

KwaZulu-Natal Province KwaZulu-Natal Provinsie

ISIFUNDAZWE SAKWAZULU-NATALI

# Provincial Gazette • Provinsiale Koerant • Igazethi Yesifundazwe


(Registered at the post office as a newspaper) • (As 'n nuusblad by die poskantoor geregistreer) (Irejistiwee njengephephandaba eposihhovisi)

## PIETERMARITZBURG

Vol. 10

10 NOVEMBER 2016 10 NOVEMBER 2016 10 KULWEZI 2016 No. 1753

Part 1 of 4



q

This gazette is also available free online at www.gpwonline.co.za

## **IMPORTANT NOTICE:**

THE GOVERNMENT PRINTING WORKS WILL NOT BE HELD RESPONSIBLE FOR ANY ERRORS THAT MIGHT OCCUR DUE TO THE SUBMISSION OF INCOMPLETE / INCORRECT / ILLEGIBLE COPY.

NO FUTURE QUERIES WILL BE HANDLED IN CONNECTION WITH THE ABOVE.

## CONTENTS

		Gazette	Page
		No.	No.
	GENERAL NOTICES • ALGEMENE KENNISGEWINGS		
93	National Environmental Management: Protected Areas Act (57/2003): Remainder of Portion 4 of the Farm Wahroonga (No. 13458) (Umgungundlovu)	1753	11
	PROCLAMATION • PROKLAMASIE		
2	KwaZulu-Natal Roads Act (4/2001): Declaration of provincial roads	1753	12
	<b>PROVINCIAL NOTICES • PROVINSIALE KENNISGEWINGS</b>		
189	Less Formal Township Establishment Act (113/1991): Erven 287, 364, 635 and 682, of Inanda B, to be		
189	subdivided into Erven 708-826 Inanda B, Registration Division FT, eThekwini Municipality Wet op Minder Formele Dorpstigting (113/1991): Erwe 287, 364, 635 en 682, van Inanda B, onderverdeel te	1753	71
100	word in Erwe 708-826, Inanda B, Registrasie Afdeling FT, eThekwini Municipaliteit	1753	72
190	National Environmental Management Act (107/1998): Application for Environmental Authorisation to undertake the following activities	e 1753	74
37	Road Carrier Permits: KwaZulu-Natal	1753	75

## IMPORTANT ANNOUNCEMENT

Closing times for the **ORDINARY WEEKLY** *KWAZULU-NATAL PROVINCIAL GAZETTE* 

The closing time is 15:00 sharp on the following days:

26 April 2016, Tuesday for the issue of Thursday 05 May 2016 > 05 May 2016, Thursday for the issue of Thursday 12 May 2016 > 12 May 2016, Thursday for the issue of Thursday 19 May 2016 > 19 May 2016, Thursday for the issue of Thursday 26 May 2016 26 May 2016, Thursday for the issue of Thursday 02 June 2016 02 June 2016, Thursday for the issue of Thursday 09 June 2016 09 June 2016, Thursday for the issue of Thursday 16 June 2016 15 June 2016, Wednesday for the issue of Thursday 23 June 2016 23 June 2016, Thursday for the issue of Thursday 30 June 2016 30 June 2016, Thursday for the issue of Thursday 07 July 2016 07 July 2016, Thursday for the issue of Thursday 14 July 2016 14 July 2016, Thursday for the issue of Thursday 21 July 2016 > 21 July 2016, Thursday for the issue of Thursday 28 July 2016 28 July 2016, Thursday for the issue of Thursday 04 August 2016 03 August 2016, Wednesday for the issue of Thursday 11 August 2016 11 August 2016, Thursday for the issue of Thursday 18 August 2016 18 August 2016, Thursday for the issue of Thursday 25 August 2016 25 August 2016, Thursday for the issue of Thursday 01 September 2016 > 01 September 2016, Thursday for the issue of Thursday 08 September 2016 08 September 2016, Thursday for the issue of Thursday 15 September 2016 15 September 2016, Thursday for the issue of Thursday 22 September 2016 22 September 2016, Thursday for the issue of Thursday 29 September 2016 29 September 2016, Thursday for the issue of Thursday 06 October 2016 06 October 2016, Thursday for the issue of Thursday 13 October 2016 13 October 2016, Thursday for the issue of Thursday 20 October 2016 20 October 2016, Thursday for the issue of Thursday 27 October 2016 27 October 2016, Thursday for the issue of Thursday 03 November 2016 03 November 2016, Thursday for the issue of Thursday 10 November 2016 10 November 2016, Thursday for the issue of Thursday 17 November 2016 17 November 2016, Thursday for the issue of Thursday 24 November 2016 24 November 2016, Thursday for the issue of Thursday 01 December 2016 > 01 December 2016, Thursday for the issue of Thursday 08 December 2016 08 December 2016, Thursday for the issue of Thursday 15 December 2016 > 14 December 2016, Wednesday for the issue of Thursday 22 December 2016 > 21 December 2016, Wednesday for the issue of Thursday 29 December 2016

# LIST OF TARIFF RATES FOR PUBLICATION OF NOTICES COMMENCEMENT: 1 APRIL 2016

## NATIONAL AND PROVINCIAL

Notice sizes for National, Provincial & Tender gazettes 1/4, 2/4, 3/4, 4/4 per page. Notices submitted will be charged at R1000 per full page, pro-rated based on the above categories.

Pricing for National, Provincial - Variable Priced Notices							
Notice Type	Page Space	New Price (R)					
Ordinary National, Provincial	1/4 - Quarter Page	250.00					
Ordinary National, Provincial	2/4 - Half Page	500.00					
Ordinary National, Provincial	3/4 - Three Quarter Page	750.00					
Ordinary National, Provincial	4/4 - Full Page	1000.00					

## **EXTRA-ORDINARY**

All Extra-ordinary National and Provincial gazette notices are non-standard notices and attract a variable price based on the number of pages submitted.

The pricing structure for National and Provincial notices which are submitted as **Extra ordinary submissions** will be charged at **R3000** per page.

The **Government Printing Works** (**GPW**) has established rules for submitting notices in line with its electronic notice processing system, which requires the use of electronic *Adobe* Forms. Please ensure that you adhere to these guidelines when completing and submitting your notice submission.

## **CLOSING TIMES FOR ACCEPTANCE OF NOTICES**

- 1. The *Government Gazette* and *Government Tender Bulletin* are weekly publications that are published on Fridays and the closing time for the acceptance of notices is strictly applied according to the scheduled time for each gazette.
- 2. Please refer to the Submission Notice Deadline schedule in the table below. This schedule is also published online on the Government Printing works website <u>www.gpwonline.co.za</u>

All re-submissions will be subject to the standard cut-off times. All notices received after the closing time will be rejected.

Government Gazette Type	Publication Frequency	Publication Date	Submission Deadline	Cancellations Deadline
National Gazette	Weekly	Friday	Friday 15h00 for next Friday	Tuesday, 12h00 - 3 days prior to publication
Regulation Gazette	Weekly	Friday	Friday 15h00, to be published the following Friday	Tuesday, 12h00 - 3 days prior to publication
Petrol Price Gazette	As required	First Wednesday of the month	One week before publication	3 days prior to publication
Road Carrier Permits	Weekly	Friday	Thursday 15h00, to be published the following Friday	3 days prior to publication
Unclaimed Monies (justice, labour or lawyers)	January / As required 2 per year	Any	15 January / As required	3 days prior to publication
Parliament (acts, white paper, green paper)	As required	Any		3 days prior to publication
Manuals	As required	Any	None	None
State of Budget (National Treasury)	Monthly	Any	7 days prior to publication	3 days prior to publication
Legal Gazettes A, B and C	Weekly	Friday	One week before publication	Tuesday, 12h00 - 3 days prior to publication
Tender Bulletin	Weekly	Friday	Friday 15h00 for next Friday	Tuesday, 12h00 - 3 days prior to publication
Gauteng	Weekly	Wednesday	Two weeks before publication	3 days after submission deadline
Eastern Cape	Weekly	Monday	One week before publication	3 days prior to publication
Northern Cape	Weekly	Monday	One week before publication	3 days prior to publication
North West	Weekly	Tuesday	One week before publication	3 days prior to publication
KwaZulu-Natal	Weekly	Thursday	One week before publication	3 days prior to publication
Limpopo	Weekly	Friday	One week before publication	3 days prior to publication
Mpumalanga	Weekly	Friday	One week before publication	3 days prior to publication
Gauteng Liquor License Gazette	Monthly	Wednesday before the First Friday of the month	Two weeks before publication	3 days after submission deadline
Northern Cape Liquor License Gazette	Monthly	First Friday of the month	Two weeks before publication	3 days after submission deadline
National Liquor License Gazette	Monthly	First Friday of the month	Two weeks before publication	3 days after submission deadline
Mpumalanga Liquor License Gazette	2 per month	Second & Fourth Friday	One week before	3 days prior to publication

## **NOTICE SUBMISSION PROCESS**

- 3. Download the latest *Adobe* form, for the relevant notice to be placed, from the **Government Printing Works** website <u>www.gpwonline.co.za</u>.
- 4. The Adobe form needs to be completed electronically using Adobe Acrobat / Acrobat Reader. Only electronically completed Adobe forms will be accepted. No printed, handwritten and/or scanned Adobe forms will be accepted.
- 5. The completed electronic *Adobe* form has to be submitted via email to <u>submit.egazette@gpw.gov.za</u>. The form needs to be submitted in its original electronic *Adobe* format to enable the system to extract the completed information from the form for placement in the publication.
- 6. Each notice submission should be sent as a single email. The email should contain **all documentation relating to a particular notice submission**, each as a separate attachment:
  - 6.1. Electronically completed *Adobe* form, specific to the type of notice that is to be placed.
    - 6.1.1. For National *Government Gazette* or *Provincial Gazette* notices, the notices must be accompanied by an electronic Z95 or Z95Prov *Adobe* form
    - 6.1.2. The notice content (body copy) **MUST** be a separate attachment.
  - 6.2. Proof of Payment / Purchase Order: **Government Printing Works** account customer must include a copy of their Purchase Order. **Non-Government Printing Works** account customer needs to submit the proof of payment for the notice
  - 6.3. Where separate notice content is applicable (Z95, Z95 Prov and TForm 3, it should also be attached as a separate attachment. (See specifications below, point 11).
  - 6.4. Any additional notice information if applicable.
- 7. The electronic *Adobe* form will be taken as the primary source for the notice information to be published. Instructions that are on the email body or covering letter that contradicts the notice form content will not be considered. The information submitted on the electronic *Adobe* form will be published as-is.
- 8. To avoid duplicated publication of the same notice and double billing, Please submit your notice ONLY ONCE.
- 9. Notices brought to **GPW** by "walk-in" customers on electronic media can only be submitted in *Adobe* electronic form format. All "walk-in" customers with notices that are not on electronic *Adobe* forms will be routed to the Contact Centre where they will be assisted to complete the forms in the required format.
- 10. Should a customer submit a bulk submission of hard copy notices delivered by a messenger on behalf of any organisation e.g. newspaper publisher, the messenger will be referred back to the sender as the submission does not adhere to the submission rules.

## COPY (SEPARATE NOTICE CONTENT DOCUMENT)

- 11. Where the copy is part of a separate attachment document for Z95, Z95Prov and TForm03
  - 11.1. Copy of notices must be supplied in a separate document and may not constitute part of any covering letter, purchase order, proof of payment or other attached documents.

The content document should contain only one notice. (You may include the different translations of the same notice in the same document).

11.2. The notice should be set on an A4 page, with margins and fonts set as follows:

Page size = A4 Portrait with page margins: Top = 40mm, LH/RH = 16mm, Bottom = 40mm; Use font size: Arial or Helvetica 10pt with 11pt line spacing;

Page size = A4 Landscape with page margins: Top = 16mm, LH/RH = 40mm, Bottom = 16mm; Use font size: Arial or Helvetica 10pt with 11pt line spacing;

## CANCELLATIONS

- 12. Cancellation of notice submissions are accepted by GPW according to the deadlines stated in the table above in point 2. Non-compliance to these deadlines will result in your request being failed. Please pay special attention to the different deadlines for each gazette. Please note that any notices cancelled after the cancellation deadline will be published and charged at full cost.
- 13. Requests for cancellation must be sent by the original sender of the notice and must accompanied by the relevant notice reference number (N-) in the email body.

## **A**MENDMENTS TO NOTICES

14. With effect from 01 October 2015, **GPW** will not longer accept amendments to notices. The cancellation process will need to be followed according to the deadline and a new notice submitted thereafter for the next available publication date.

## REJECTIONS

- 15. All notices not meeting the submission rules will be rejected to the customer to be corrected and resubmitted. Assistance will be available through the Contact Centre should help be required when completing the forms. (012-748 6200 or email info.egazette@gpw.gov.za). Reasons for rejections include the following:
  - 15.1. Incorrectly completed forms and notices submitted in the wrong format, will be rejected.
  - 15.2. Any notice submissions not on the correct Adobe electronic form, will be rejected.
  - 15.3. Any notice submissions not accompanied by the proof of payment / purchase order will be rejected and the notice will not be processed.
  - 15.4. Any submissions or re-submissions that miss the submission cut-off times will be rejected to the customer. The Notice needs to be re-submitted with a new publication date.

## **A**PPROVAL OF NOTICES

- 16. Any notices other than legal notices are subject to the approval of the Government Printer, who may refuse acceptance or further publication of any notice.
- 17. No amendments will be accepted in respect to separate notice content that was sent with a Z95 or Z95Prov notice submissions. The copy of notice in layout format (previously known as proof-out) is only provided where requested, for Advertiser to see the notice in final Gazette layout. Should they find that the information submitted was incorrect, they should request for a notice cancellation and resubmit the corrected notice, subject to standard submission deadlines. The cancellation is also subject to the stages in the publishing process, i.e. If cancellation is received when production (printing process) has commenced, then the notice cannot be cancelled.

## **GOVERNMENT PRINTER INDEMNIFIED AGAINST LIABILITY**

- 18. The Government Printer will assume no liability in respect of-
  - 18.1. any delay in the publication of a notice or publication of such notice on any date other than that stipulated by the advertiser;
  - 18.2. erroneous classification of a notice, or the placement of such notice in any section or under any heading other than the section or heading stipulated by the advertiser;
  - 18.3. any editing, revision, omission, typographical errors or errors resulting from faint or indistinct copy.

## LIABILITY OF ADVERTISER

19. Advertisers will be held liable for any compensation and costs arising from any action which may be instituted against the Government Printer in consequence of the publication of any notice.

## **C**USTOMER INQUIRIES

Many of our customers request immediate feedback/confirmation of notice placement in the gazette from our Contact Centre once they have submitted their notice – While **GPW** deems it one of their highest priorities and responsibilities to provide customers with this requested feedback and the best service at all times, we are only able to do so once we have started processing your notice submission.

**GPW** has a 2-working day turnaround time for processing notices received according to the business rules and deadline submissions.

Please keep this in mind when making inquiries about your notice submission at the Contact Centre.

- 20. Requests for information, quotations and inquiries must be sent to the Contact Centre ONLY.
- 21. Requests for Quotations (RFQs) should be received by the Contact Centre at least **2 working days** before the submission deadline for that specific publication.

## **PAYMENT OF COST**

- 22. The Request for Quotation for placement of the notice should be sent to the Gazette Contact Centre as indicated above, prior to submission of notice for advertising.
- 23. Payment should then be made, or Purchase Order prepared based on the received quotation, prior to the submission of the notice for advertising as these documents i.e. proof of payment or Purchase order will be required as part of the notice submission, as indicated earlier.
- 24. Where there is any doubt about the cost of publication of a notice, and in the case of copy, an enquiry, accompanied by the relevant copy, should be addressed to the Gazette Contact Centre, **Government Printing Works**, Private Bag X85, Pretoria, 0001 email: <u>info.egazette@gpw.gov.za</u> before publication.
- 25. Overpayment resulting from miscalculation on the part of the advertiser of the cost of publication of a notice will not be refunded, unless the advertiser furnishes adequate reasons why such miscalculation occurred. In the event of underpayments, the difference will be recovered from the advertiser, and future notice(s) will not be published until such time as the full cost of such publication has been duly paid in cash or electronic funds transfer into the **Government Printing Works** banking account.
- 26. In the event of a notice being cancelled, a refund will be made only if no cost regarding the placing of the notice has been incurred by the **Government Printing Works**.
- 27. The **Government Printing Works** reserves the right to levy an additional charge in cases where notices, the cost of which has been calculated in accordance with the List of Fixed Tariff Rates, are subsequently found to be excessively lengthy or to contain overmuch or complicated tabulation.

## **PROOF OF PUBLICATION**

- 28. Copies of any of the *Government Gazette* or *Provincial Gazette* can be downloaded from the **Government Printing Works** website <u>www.gpwonline.co.za</u> free of charge, should a proof of publication be required.
- 29. Printed copies may be ordered from the Publications department at the ruling price. The **Government Printing Works** will assume no liability for any failure to post or for any delay in despatching of such *Government Gazette*(s).

## **GOVERNMENT PRINTING WORKS CONTACT INFORMATION**

Physical Address: Government Printing Works 149 Bosman Street Pretoria Postal Address: Private Bag X85 Pretoria 0001

For Gazette and Notice submissions: Gazette Submissions: For queries and quotations, contact: Gazette Contact Centre:

Contact person for subscribers: Mrs M. Toka:

## GPW Banking Details:

Bank: ABSA Bosman Street Account No.: 405 7114 016 Branch Code: 632-005

E-mail: <u>submit.egazette@gpw.gov.za</u> E-mail: <u>info.egazette@gpw.gov.za</u> Tel: 012-748 6200

E-mail: subscriptions@gpw.gov.za Tel: 012-748-6066 / 6060 / 6058 Fax: 012-323-9574

## GENERAL NOTICES • ALGEMENE KENNISGEWINGS

## NOTICE 93 OF 2016

# ECONOMIC DEVELOPMENT, TOURISM AND ENVIRONMENTAL AFFAIRS IN KWAZULU-NATAL

## NATIONAL ENVIRONMENTAL MANAGEMENT: PROTECTED AREAS, 2003

## (ACT NO. 57 OF 2003)

## OFFICE OF THE CEO OF EZEMVELO KZN WILDLIFE NOTICE OF INTENTION TO RE-DECLARE CERTAIN NATURE RESERVES IN KWAZULU-NATAL IN TERMS OF THE NATIONAL ENVIRONMENTAL MANAGEMENT: PROTECTED AREAS, 2003 (ACT NO. 57 OF 2003).

Notice in terms of section 33(1) of the National Environmental Management: Protected Areas Act No. 57 of 2003 is hereby given by the CEO of Ezemvelo KZN Wildlife of the intention to request the Honourable Mr. Sihle Zikalala, MPP MEC: KwaZulu-Natal Department of Economic Development, Tourism and Environmental Affairs to re-declare the areas of the following Nature Reserves in terms of section 23 of the Act: Gxalingenwa Nature Reserve (Harry Gwala DM); Kwa Yili Nature Reserve (Harry Gwala DM); Manguzi Nature Reserve (Umkhanyakude DM); Nsikeni Nature Reserve (Harry Gwala DM); Richards Bay Nature Reserve (Uthungulu DM) and Vernon Crookes Nature Reserve (Ugu DM).

A request will also be made to declare the Remainder of Portion 4 of the Farm Wahroonga (No. 13458) (Umgungundlovu) to be a nature reserve in terms of section 23 of the Act.

Maps and diagrams indicating location and extent of the areas may be viewed at Ezemvelo KZN Wildlife office, Queen Elizabeth Park,Pietermaritzburg or on www.kznwildlife.com and, if available, at the protected area's reception.

Members of the public are hereby invited to submit written representation on or objections to this notice of the intention to make the proposed declarations and designation, within 60 days of its publication. Written submissions must be lodged with the Chief Executive Officer: KwaZulu-Natal Nature Conservation Board Attention Ms P Phenyane, P.O. Box 13053, Cascades, 3202 or Phumelela.Phenyane@kznwildlife.com or faxed to 086 556 9487

## **PROCLAMATION • PROKLAMASIE**

## **PROCLAMATION 2 OF 2016**

## **DECLARATION OF PROVINCIAL ROADS**

In terms of section 7 of the KwaZulu Natal Roads Act, 2001 (Act No. 4 of 2001), the Minister declares that as from the date of publication hereof-

- a) the roads specified in Schedule A hereunder, shall in terms of section 7(2)(b)(iii) be closed and cease to be main roads, which the public has the right to use; and
- b) the roads specified in Schedule B hereunder, shall in terms of section 7(2)(b)(iii) be closed and cease to be district roads which the public has the right to use; and
- c) the roads specified in Schedule C hereunder, shall in terms of section 7(2)(b)(iii) be closed and cease to be local roads which the public has the right to use; and
- d) the roads specified in Schedule D hereunder, shall in terms of section 7(2)(a) be a main road; and
- e) the roads specified in Schedule E hereunder, shall in terms of section 7(2)(a) be district roads; and
- f) the roads specified in Schedule F hereunder, shall in terms of section 7(2)(a) be local roads.

## UKWETHULWA KWEMIGWAQO EMIKHULU

Ngokwesigaba 7 se KwaZulu Natal Roads Act, 2001 (Act No. 4 of 2001), ungqongqoshe wethula ukuthi kusukela ngosuku lokushicilelwa-

- a) imigwaqo ebalulwe kuHlelo A ngaphansi, ngokwesigaba 7(2)(b)(iii) kumele ivalwe kuphele ukuba ibe imigwaqo emikhulu , abantu bonke abanegunya lokuyisebenzisa; kanye
- b) imigwaqo ebalulwe kuHlelo B ngaphansi, ngokwesigaba 7(2)(b)(iii) kumele ivalwe kuphele ukuba imigwaqo yezifunda le imphakathi onegunya lokuyisebenzisa; kanye
- c) nemigwaqo ebalulwe kuHlelo C ngaphansi, ngokwesigaba 7(2)(b)(iii) ) kumele ivalwe kuphele ukuba imigwaqo yangaphakathi le imiphakathi onegunya lokuyisebenzisa; kanye
- d) nomgwaqo ebalulwe kuHlelo D ngaphansi, ngokwesigaba 7(2)(a) kumele ibe nomgwaqo omkhulu; kanye
- e) nemigwaqo ebalulwe kuHlelo E ngaphansi, ngokwesigaba 7(2)(a) kumele ibe imigwaqo yesifunda; kanye
- f) nemigwaqo ebalulwe kuHlelo F ngaphansi, ngokwesigaba 7(2)(a) kumele ibe imigwaqo yangaphakathi.

## **SCHEDULE / UHLELO A**

Main Road 2 Section 5: Empangeni Rail – Msunduze River Groodpad 2 Trajek 5: Empangenispoor - Msunduzerivier

Main Road 168: Cleopatra Hill Road Grootpad 168: Cleopatra-heuwel

Main Road 253: Empangeni – Ntambanana Groodpad 253: Empangeni – Ntambanana

Main Road 283: Donnybrook – Comrie Siding Groodpad 283: Donnybrook – Comriesylyn Main Road 299: Bulwer station – Mondi Halt Grootpad 299: Bulwerstasie – Mondi-Halte

Main Road 320: Pevensy – Transkei Border Groodpad 320: Pevensey – Transkei Grens

Main Road 327: Hluku Station Road Grootpad 327: Pad na Hklukustasie

Main Road 333: Hermanus Kraal – Klip River Umgwaqo Omkhulu u-333: Hermanus Kraal – Umfula iKlip

Main Road 395: Port Edward – Port Shepstone Grootpad 196: Marburg – Port Shepstone

Main Road 397: Monzi Road Grootpad 397: Monzipad

Main Road 416: Ingeli - Staffords Post

Main Road 417: Harding - Easter Gate

Main Road 430: Eston - Mpumalanga Umgwaqo Omkhulu u-430: Eston – Mpumalanga

Main Road 487: Swart Umfolozi – KwaMame Clinic Umgwaqo Omkhulu u-487: Swart Umfolozi – Umtholapilo KwaMame

Main Road 494: Nseleni - Enhlabosini Umgwaqo Omkhulu u-494: Nseleni - Enhlabosini

Main Road 517: Nseleni Township Road Grootpad 517: Nseleni Dorpsgebied

Main Road 520: Uplands – Ramsgate Grootpad 520: Uplands – Ramsgate

Main Road 576: Canelands North Link Road

Main Road 601: Kokstad-Franklin-Spitzkop Grootpad 601: Kokstad – Franklin - Spitzkop

Main Road 602

Section 1: Wagners Kraal – Llewellyn Trajek 1: Wagners Kraal – Llewellyn

Section 2: Llewellyn – Arnolds Trajek 2: Llewellyn – Arnolds

Main Road 604: Matatiele - Swartberg Grootpad 604: Matatiele - Swartberg

Main Road 605: Cedarville – Kakashill Grootpad 605: Cedarville – Kakashill

Main Road 606: Konigs Kroon – Springfontein Grootpad 606: Konigs Kroon – Springfontein

Main Road 607: Stryd Fontein – Hartebeeste Fontein Grootpad 607: Stryd Fontein – Hartebeeste Fontein

Main Road 609: Matatiele - Kokstad Grootpad 609: Matatiele - Kokstad Main Road 611: Cedarville – Meadowbrook Grootpad 611: Cedarville – Meadowbrook

Main Road 612: Matatiele – Pigeon Rocks Grootpad 612: Matatiele – Pigeon Rocks

Main Road 616: Kingscote – Ndawana Grootpad 616: Kingscote – Ndawana

Main Road 617: Underberg By-Pass (on line) Grootpad 617: Underberg-Verbypad (wat gebou moed word)

Main Road 728: Avondale - Main Road 197-3 (DM)

## **SCHEDULE / UHLELO B**

District Road 75: Wartburg – Camel Hoek Distrikpad 75: Wartburg – Camel Hoek

District Road 80: Main Road 12 - Wintershoek Distrikpad 80: Grootpad 12 - Wintershoek

District Road No. 280: Cronjes Flat - Maria Distrikspad No. 280: Cronjes Flat - Maria

District Road 361: Avon – Drayton Distrikspad 361 : Avon – Drayton

District Road 385: Malanspruit – uMngwenya River (incorporating portion of By-road 311) Distrikpad 385: Malanspruit – uMngwenyarivier (waarby gedeelte van Sypad 311 ingesluit is)

District Road 423: Gordon – De Wet Stream Distrikpad: Gordon – De Wet Stream

District Road No. 425: Wilhelmshohe - Rama Distrikpad 425: Wilhelmshohe - Rama

District Road 452: District Road 280 - Verdriet Distrikspad 452: Distrikspad 280 - Verdriet

District Road No. 536: Main Road No. 46 – Nyembe Distrikpad No. 155: Grootpad 46 – Nyembe

District Road 569: Main Road 41 – Brakspruit Distrikpad 569: Grootpad 41 – Brakspruit

District Road 604: Stryfontein – Melk Spruit Umgwaqo Wesifunda u-604: Stryfontein – Melk Spruit

District Road 692: Rose Valley – Doornkloof Umgwaqo wesifunda692: Rose Valley- Doornkloof

District Road 1202: Ngwangwane River - Ingwangwane Umgwaqo Wesifunda u-1202: uMfula iNgwangwane – Ingwangwane

District Road 1220: Main Road 7-3 – Mkomazi River (DC43) Umgwaqo Wesifunda u-1220: Umgwaqo Omkhulu u7-3 – Umfula uMkhomazi (DC43)

District Road 1255: Diepsloot – Nooitgedacht Umgwaqo Wesifunda u-1255: Diepsloot - Nooitgedacht

District Road 1264: Tugela River - Busingatha River

District Road 1297: Main Road 294 – Ngwebini River (DC24)

District Road 1321: Jakkalsdans – Nondweni River Umgwaqo Wesifunda u-1321: Jakkalsdans – Umfula iNondweni

District Road 1640: Amangcolosi – Hotsprings Umgwaqo Wesifunda u-1640: Amangcolosi – Hotsprings

District Road 1809: District Road 1813 - Mbebe Umgwaqo Wesifunda u-1809: Umgwaqo Wesifunda u-1813 – Mbebe

District Road 1826: Main Road 234 - Vungama Umgwaqo Wesifunda u-1826: Umgwaqo omkhulu u-234 - Vungama

District Road 1844: Zaohele - KwaGabela Umgwaqo Wesifunda u-1844: Zaohele – KwaGabela

District Road 1930: Mnyane River - Eureka Umgwaqo Wesifunda u-1930: Umfula Mnyane - Eureka

District Road 2072: Edukingane Loop Road Umgwaqo Wesifunda u-2072: Edukingane Loop Road

District Road 2087: Main Road 123 – Emakhuzeni School Umgwaqo Wesifunda u-2087: Umgwaqo Omkhulu u-123 – Isikole Emakhuzeni

District Road 2158: The Fens – Trig Beacon 60 Umgwaqo wesifunda u-2158: The Fens – Trig Beacon 60

District Road 2283: Hohloza – Bhekuzulu Umgwaqo Wesifunda u-2283: Hohloza – Bhekuzulu

District Road 2394: District Road 1560 - Mtengu UMgwaqo wesiFunda u-2394: UMgwaqo wesiFunda u-1560 - Mtengu

## SCHEDULE / UHLELO C

Local Road 150: Main Road 280 – Local Road 321 (DC23) Umgwaqo Wangaphakathi u-150: Umgwaqo Omkhulu u-280 – Umgwaqo Wangaphakathi u-321 (DC23)

Local Road 321: Loraine – Doorn Vlakte Umgwaqo Wangaphakathi u-321: Loraine – Doorn Vlakte

Local Road 343: District Road 436 – Deighton Umgwaqo Wangaphakathi u-343: Umgwaqo Wesifunda u-436 – Deighton

Local Road 362: District Road 75 – Sherbrook (DC22) Umgwaqo Wangaphakathi u-362: Umgwaqo Wesifunda u-75 - Sherbrook (DC22)

Local Road 444: Situlwane River - Conniston Umgwaqo Wangaphakathi u-444: Umfula iSitulwane - Conniston

Local Road 456: Aasvoelkop – Tugela River Umgwaqo Wangaphakathi u-456: Aasvoelkop – Tugela River

Local Road 457: Mbango - Zemazema Umgwaqo Wangaphakathi u-457: Mbango - Zemazema

Local Road 523: Local Road 586 – Mpushini River (DC28) Umgwaqo Wangaphakathi u-523: Umgwaqo Wangaphakathi u-586 – Umfula uMpushini (DC28)

Local Road 542: Nibula – False Bay Umgwaqo Wangaphakathi u- 542: Nibula – False Bay Local Road 544: Lake St. Lucia – False Bay Umgwaqo Wangaphakathi u- 544: Lake St. Lucia – False Bay

Local Road 586: Ngogo – Mbulumbulu River Umgwaqo Wangaphakathi u-586: Ngongo – Umfula iMbulumbulu

Local Road 625: Hillendale Waterworks – Sobamdlovu Waterworks Umgwaqo Wangaphakathi u-625: Esikhungweni samanzi eHillendale – Esikhungweni samanzi eSobamdlovu

Local Road 932: Morven – Kangala Post Office Umgwaqo Wangaphakathi u-932: Morven – Eposini iKangala

Local Road 1060: Klipwal Gold Mine - Kortnek Umgwaqu Wangaphakathi u-1060: Klipwal Gold Mine - Kortnek

Local Road 1259: Mayeni – Mpemvu Umgwaqo Wangaphakathi u-1259: Mayeni – Mpemvu

Local Road 1266: Main Road 701 – Maduma Umgwaqo Wangaphakathi u-1266: Umgwaqo Omkhulu u-701 – iMaduma

Local Road 1345: Drakensberg – Heartsease Umgwaqo Wangaphakati u-1345: Drakensberg – Heartsease

Local Road 1545: Itshelejuba Mission - District Road 1544 (DC26) Umgwaqo Wangaphakathi u-1545: Umgwaqo Kazwelonke u-2-32 – Umgwaqo Wesifunda u-1544 (DC26)

Local Road 1553: Ezinyosini – Bushmans River (DC23) Umgwaqo Wangaphakathi u-1553: Ezinyosini - Umfula iBushmans (DC23)

Local Road 1619: District Road 1203 - KwaSithole Umgwaqo Wangaphakathi u-1619: Umgwaqo Wesifunda u-1203 – KwaSithole

Local Road 1651: Main Road 127-1 – Gomane Umgwaqo Wangaphakathi u-127-1: Umgwaqo Omkhulu u-127-1 – Gomane

Local Road 1655: District Road 14 – Local Road 1654 Umgwaqo Wangaphakathi u-1655: Umgwaqo Wesifunda u-14 – Umgwaqo Wangaphakathi u-1654

Local Road 1356: Loza River – Etembeni Mission Umgwaqo Wangaphakathi u-1356: Umfula Loza – eThembeni Mission

Local Road 1736: Mngobokazi – Manqoba (DC27) Umgwaqo Wangaphakathi u–1736: Mngobokazi – Manqoba (DC27)

Local Road 1753: District Road 371 – Rocky Drift School (DC22) Umgwaqo Wangaphakathi u-1753: Umgwaqo Wesifunda u-371 – Isikole iRocky Drift (DC22)

Local Road 1954: District Road 1297 – District Road 1301 (DC24) Umgwaqo Wangaphakathi u-1954: Umgwaqo Wesifunda u-1297 - Umgwaqo Wesifunda u-1301 (DC24)

## **SCHEDULE / UHLELO D**

## Main Road 2-5: Main Road 2 Section 4 – National Road 2 Section 29 (DC28)

From its intersection with Main Road 2-4 and Main Road 496 within Empangeni, proceeding in a northeasterly direction over Erfs 1/8906 of Empangeni, 1/8001 of Empangeni, RE/8906 of Empangeni, RE/11447 of Richards Bay, 11532 of Richards Bay, 8258 of Empangeni Ext. 31, RE/11445 of Richards Bay, 3/11466 of Richards Bay, RE/14943 of Richards Bay, 2/15662, terminating at its junction with National Road 2-29.

Umgwaqo omkhulu u2-5: Umgwaqo omkhulu u-2 Isigaba 4 – Umgwaqo kazwelonke u-2 Isigaba 29 (DC28)

Usukela enhlanganweni yawo nomgwaqo omkhulu u-2-4 nomgwaqo omkhulu u-496 phakathi neMpangeni, uqhubeke ubheke enyakatho-mpumalanga phezu kwama-Erf 1/8906 of Empangeni, 1/8001 of Empangeni, RE/8906 of Empangeni RE/11447 of Richards Bay, 11532 of Richards Bay, 8258 of Empangeni Ext. 31, RE/11445 of Richards Bay, 3/11466 of Richards Bay, RE/14943 of Richards Bay, 2/15662, uphele enhlanganweni yawo nomgwaqo kazwelonke u-2-29.

### Main Road 87: Valley Vista – Ramsgate (DC21)

From its junction with Main Road 200 near Valley Vista, proceeding in a south-easterly direction over Waldheim No. 6922, terminating at the Ramsgate TLC boundary.

#### Umgwaqo Valley Vista – Ramsgate (DC21)

Usukela enhlanganweni yawo nomgwaqo omkhulu u-200 eduze nase Valley Vista, uqhubeke ubheke eningizimu-mpumalanga phezu kwase Waldheim No. 6922, uphele kumngcele wase Ramsgate TLC.

# Main Road 168: Main Road 28 Section 1 – uKhahlamba-Drakensberg Park (Highmoor Forest) boundary (DC22)

From its junction with Main Road 28-1, proceeding in a general westerly direction, over Jackals Kop No. 12769, over Sam No. 14937, passing Fairfield, entering Cleopatra No. 7439, passing Cleopatra, terminating at the uKhahlamba-Drakensberg Park (Highmoor Forest) boundary.

## Umgwaqo Omkhulu u-168: Umgwaqo Omkhulu u-28 Isigaba 1 – Umngcele wase-uKhahlamba-Drakensberg Park (Highmoor Forest) (DC22)

Usukela enhlanganweni yawo noMgwaqo Omkhulu u-28-1, uqhubeke ubheke entshonalanga, phezu kwe-Jackals Kop No. 12769, phezu kwe-Sam No. 14937, udlule eFairfield, ungene eCleopatra No. 7439, udlule eCleopatra, uphele kumngcele wase-Ukhahlamba-Drakensberg Park (Highmoor Forest).

## Main Road 240: Main Road 2 Section 4 - Main Road 230 (DC 28)

From its junction with Main Road 2-4, proceeding in a general northerly direction over Obanjeni No. 17853, Lot 83B Obanjeni No. 9387 and Reserve No. 9 No. 15829, changing to a general north-westerly direction, crossing the Mlalazi and Yetheni Rivers and the Yeheni area, passing Trig Beacon No. 115 and the Zinqobele School at Ngonyameni, crossing the Mazane River, passing the Endlovini School, over the Ngoye Forest Reserve No. 15784, Reserve No. 9 No. 15829 and Reserve No. 17 No. 15837, crossing the Mhlatuzana and Mateku Rivers, passing the Maqhwakazi School, terminating at its junction with Main Road 230 at KwaMaqwakazi.

## Umgwaqo Omkhulu u-240: Umgwaqo Omkhulu u-2 Isigaba 4 – Umgwaqo Omkhulu u-230 (DC 28)

Usukela enhlanganweni yawo nomgwaqo omkhulu u-2-4, uqhubeke ubheke enyakatho phezu kwase Obanjeni No. 17853, Lot 83B Obanjeni No. 9387 kanye naku Reserve No. 9 No. 15829, ujike ubheke enyakathontshonalanga, uwele imifula uMlalazi neYetheni nendawo yaseYeheni, udlule isikhonkwana No. 115 kanye nesikole iZinqobele eNgonyameni, uwele umfula iMazane, udlule isikole Endlovini, phezu kwasoNgoye Forest Reserve No. 15784, ungene kuReserve No. 9 No. 15829 kanye nakuReserve No. 17 No. 15837, uwele imifula uMlatuzana neMateku, udlule isikole iMaqhwakazi, uphele enhlanganweni yawo nomgwaqo Omkhulu u-230 eKaMaqwakazi.

### Main Road 241: Main Road 296 – Jakkalspan (DC25)

From its junction with Main Road 296, near the Trig. Beacon No. 120, proceeding in a general easterly direction over Blauwbosch Laagte A No. 8892 and Osizweni No. 15960, changing to a general northerly direction, passing the Osizweni Clinic, over Johnstown A No. 8799 and Buhle Bomzinyathi A No. 17494, terminating at its junction with Main Road 483 near Jakkalspan.

### Umgwaqo Omkhulu u-241: Umgwaqo Omkhulu u-296 - Jakkalspan (DC25)

Usukela enhlanganweni yawo nomgwaqo omkhulu u-296 eduze kwesikhonkwane No. 120, uqhubeke ubheke empumalanga phezu kwase-Blauwbosch Laagte A No. 8892 kanye nase-Osizweni No. 15960, ujike ubheke enyakatho, udlule umtholampilo i-Osizweni, phezu kwase-Johnstown A No. 8799 kanye noBuhle Bomzinyathi A No. 17494, uphele enhlanganweni yawo nomgwaqo omhkulu u-483 eduze ne-Jakkalspan.

### Main Road 253: Main Road 230 - Main Road 47 Section 3 (DC28)

From its junction with Main Road 230 near the Ngqwatayi station, proceeding in a general north-westerly direction over Lot 225 Empangeni No. 12052, crossing a railway line and the Okula River, over Bolarum No. 11571, Lot 227 Empangeni No. 12061, Lot 229 Empangeni No. 9983, Lot 239 Empangeni No. 12280,

Prospect Estate No. 10974, passing the Ngogodo School, entering Lot 241 Empangeni No. 11058, passing the Ngogodo station, crossing the railway line, crossing the Ozwana River, running along the common boundary of Bella Vista No. 16560 and Sub 3 of Piccadilly No. 10985, then that of Bella Vista No. 16560 and Thorncreek No. 11542, passing Heatonville, crossing the railway line again, over Sub 5 of Piccadilly No. 10985, Elliningham No. 11478, running alongside then crossing the Ntambanana River, over Lot 272 Empangeni No. 12922, crossing the Ntambanana River again, over Lot 273 Empangeni No. 14129, passing Ntambanana, over Lot 274 Empangeni No. 13216, crossing the Mfolozana River, over Lot 281 Empangeni No. 12782, running along the common boundary of Lot 275 Empangeni No. 12724 and Lot 279 Empangeni No. 12778, over Lot 279 Empangeni No. 12778, Lot 280 Empangeni No. 13074, Lot 303 Empangeni No. 12670, Lot 277 Empangeni No. 12671, passing the Trig. Beacon No. 277, over Lot 303 Empangeni No. 12670 again, entering Reserve No. 11 No. 15831, passing Upper Nseleni, passing the Dumezweni and Esiqhomaneni Schools, passing the Trig. Beacon No. 45, passing the Maphukanqola School, passing the KwaYanguye Clinic, changing to a general south-westerly direction in the Ngaba area, passing the Yanguye and Inqaba Schools, over Morgenzon A No. 6126, passing Morgenzon, over 149B No. 9500, passing Nooitgedacht, crossing the Manzimnyama River, over Elizabeth No. 6143, crossing the Mfule River, entering Boegoenek No. 15636, terminating at its junction with Main Road 47-3 near Ithubalethu.

Umgwaqo Omkhulu u-253: Umgwaqo Omkhulu u-230 - Umgwaqo Omkhulu u-47 isigaba 3 (DC28) Usuka enhlanganweni yawo nomgwaqo omkhulu u-230 eduze nesiteshi iNgqwatayi, uqhubeke ubheke enyakatho-ntshonalanga phezu kuka Lot 225 Empangeni No. 12052, uwele ujantshi kanye nomfula Okula, phezu kuka Bolarum No. 11571, Lot 227 Empangeni No. 12061, Lot 229 Empangeni No. 9983, Lot 239 Empangeni No. 12280, Prospect Estate No. 10974, udlule isikole iNgogodo, ungene ku Lot 241 Empangeni No. 11058, udlule isiteshi iNgogodo, uwele ujantshi, uwele Umfula Ozwana, ugudle umngcele ohlukanisa iBella Vista No. 16560 kanye no Sub 3 of Piccadilly No. 10985, kanye nalowo wase Bella Vista No. 16560 kanye no Thorncreek No. 11542, udlule eHeatonville, uphinde uwele ujantshi, phezu kuka Sub 5 of Piccadily No. 10985, Elliningham No. 11478, uhambisane uphinde uwele Umfula iNtambanana, phezu kuka Lot 272 Empangeni No. 12922, uphinde uwele Umfula iNtambanana, phezu kuka Lot 273 Empangeni No. 14129, udlule eNtambanana, phezu kuka Lot 274 Empangeni No. 13216, uwele, uwele Umfula iMfolozana, phezu kuka Lot 281 Empangeni No. 12782, uhambisane nomngcele ophakathi kuka Lot 275 Empangeni No. 12724 kanye no Lot 279 Empangeni No. 12778, phezu kuka Lot 279 Êmpangeni No. 12778, Lot 280 Empangeni No. 13074, Lot 303 Empangeni No. 12670, Lot 277 Empangeni No. 12671, udlule isikhonkwane No. 277, phezu kuka Lot 303 Empangeni No. 12670, ungene ku Reserve No.11 No. 15831, udlule e-Upper Nseleni, udlule izikole iDumezweni kanye nase Esiqhomaneni, udlule isikhonkwane No. 45, udlule isikole iMaphukanqola, udlule umtholampilo KwaYanguye, ujike ubheke ngase ningizimu-ntshonalanga endaweni yase Nqaba, udlule izikole iYanguye kanye nase Inqaba, phezu kuka Morgenzon A No. 6126, udlule eMorgenzon, phezu kwase 149B No. 9500, udlule eNooitgedacht, uwele Umfula uManzimnyama, phezu kuka Elizabeth No. 6143, uwele Umfula iMfule, ungene ku Boegoenek No. 15636, uphele enhlanganweni yawo nomgwaqo omkhulu u-47 isigaba 3 eduze nase Ithubalethu.

#### Main Road 283: Main Road 23-1 – Main Road 282 (DC43)

From its junction with Main Road 23-1, proceeding in a general north-easterly direction over Lot S45 No. 5365, along the common boundary of Donnybrook No. 4910 and Lot S46 No. 5001, terminating at its junction with Main Road 282 on the north-west boundary of Lot S46 No. 5001.

## Umgwaqo Omkhulu u-283: Umgwaqo Omkhulu u-23-1 - Umgwaqo Omkhulu u-282 (DC43)

Usukela enhlanganweni yawo nomgwaqo omkhulu u-23-1, uqhubeke ubheke enyakatho-mpumalanga phezu kuka Lot S45 No. 5365, ugudle umngcele wase Donnybrook No. 4910 kanye noLot S46 No. 5001, uphele enhlanganweni yawo nomgwaqo omkhulu u-282 emngceleni osenyakatho-ntshonalanga kaLot S46 No. 5001.

## Main Road 299: Main Road 23-2 - Main Road 8-3 (DC 43)

From its junction with Main Road 23-2 near Promised Land, proceeding in a general southerly direction over Lot FP 379 No. 10055, entering over Upper Umkomaas Location No. 2 No. 16416, crossing railway line, passing the Bulwer Station and a sawmill, over FP 221 No. 9498, Epsom No. 7754, entering Lot S 84 No. 9543, crossing the Nkonzo River, over FP 232 No. 9499, over Upper Umkomaas Location No. 1 No. 16415, crossing the Gala River, entering the Gala Bush Reserve No. 16875, again over Upper Umkomaas Location No. 1 No. 16415, over Hlabeni No. 12750, H Hlabeni No. 11132, again over Hlabeni No. 12750, over Dudwick No. 3164, running along the common boundary of Mundi No. 5205 and Saltsprings No. 11500, Over Saltsprings No. 11500, entering Dronk Vlei No. 17531, terminating at its junction with Main Road 8-3 near Mondi.

## Umgwaqo Omkhulu u-299: Umgwaqo Omkhulu u-23-2 – Umgwaqo Omkhulu u-8-3 (DC43)

Usukela enhlanganweni yawo nomgwaqo omkhulu u-23-2 eduze nase Promised Land, uqhubeke ubheke eningizimu phezu kwase-Lot FP 379 No. 10055, ungene phezu kwase-Upper Umkomaas Location No. 1 No. 16415, uwele ujantshi westimela, udlule isiteshi eBulwer, phezu kuka FP 221 No. 9498, Epsom No. 7754, S 84 No. 9543, uwele umfula uNkonzo, phezu kuka FP 232 No. 9499, phezu kwase-Upper Umkomaas Location No. 2 No. 16416, ungene e-Gala Bush Reserve No. 16875, uphindele e-Upper Umkomaas Location No. 2 No. 16416, phezu kwase Hlabeni No. 12750, H Hlabeni No. 11132, ubuyele eHlabeni No. 12750, ungene e-Dudwick No. 3164, uhambe ngokulingana nomngcele wase Mundi No. 5205 nase Saltsprings No. 11500 phezu kwase Saltsprings No. 11500, ungene eDronk Vlei No. 17531, uphele enhlanganweni yawo nomgwaqo omkhulu u-8-3 eduze nase Mondi.

## Main Road 313: Pongola – Onverwacht Border Post (DC26)

From the Pongola boundary which is at a point approximately 177 meters south of its intersection with P434, proceeding in a general northerly direction over Pongola No. 61, crossing the Ncotshane River, passing the Trig. Beacon No. 89, changing to a general easterly direction, crossing the Rietspruit River and the canal, changing to a northerly direction, passing the Trig. Beacon No. 83, terminating at the South African Onverwacht Border Post to Swaziland.

#### Umgwaqo Omkhulu u-313: Pongola – Onverwacht Border Post (DC26)

Usukela emngceleni wase-Pongola emamitheni acishe abe ama-177 eningizimu yenhlangano yawo noMgwaqo Omkhulu u-434, uqhubeke ubheke enyakatho phezu kwase-Pongola No. 61, uwele umfula iNcotshane, udlule isikhonkwane No. 89, ujike ubheke empumalanga, uwele umfula iRietspruit kanye nekhanela, ujike ubheke enyakatho, udlule isikhonkwane No. 83, uphele esibondeni esitshengisa umngcele i-Onverwacht ohlukanisa iNingizimu ye-Afrikha kanye neSwaziland.

#### Main Road 320: Main Road 27-1 - Main Road 616 (DC43)

From its junction with Main Road 27-1 near the Pholela River, proceeding in a general southerly direction over Lot FP 265 No. 7667, crossing the Pholela River, entering Reichenau B No. 5797, crossing the railway line, passing the Pevensey Station and the Enhlanhleni School, passing the Trig. Beacon No. 141, over Reichenau No. 5798 and FP 319 No. 8531, entering Lot FP 198 No. 8759, crossing Main Road 7-4, passing the Trig. Beacon No. 2, again over FP 319 No. 8531, over FP 320 No. 8965, Lot FP 364 No. 11268 and Lot FP 277 A No. 9120, entering Springburn No. 16651, changing to a general south-westerly direction, over Springburn No. 11218, Umzimkulu River Lodge No. 18402 and Trout Brook No. 16342, crossing the Mzimkulu River, entering New Biggin No. 13390, running along the common boundary of Burnlea No. 15994, Kilmun No. 15096 and Pudsey No. 15201, passing the Kilmun Dam, over Lot FP 286 No. 9848 and Lot FP 132 No. 8403, entering the farm Coleford No. 7901 and the Coleford Nature Reserve, crossing the Ngwangwane River, over Melissa No. 15627, crossing the Ndawana River, entering Umkele No. 18380, terminating at its intersection with Main Road 616 and District Road 634 within the Ndawana township.

## Umgwaqo Omkhulu u-320: Umgwaqo Omkhulu u-27-1 – Umgwaqo Omkhulu u-616 (DC 43)

Usukela enhlanganweni yawo nomgwaqo omkhulu u-27-1 eduze nomfula iPholela, uqhubeke ubheke eningizimu phezu kwase Lot FP 265 No. 7667, uwele umfula iPholela, ungene ku Reichenau B No. 5797, uwele ujantshi wesitimela, udlule isiteshi iPevensey kanye nesikole Enhlanhleni, udlule isikhonkwane No. 141, phezu kwase Reichenau No. 5798 kanye nase FP 319 No. 8531, ungene ku Lot FP 198 No. 8759, unqamule umgwaqo omkhulu u-7-4, udlule isikhonkwane No. 2, uphinde phezu kwase FP 319 No. 8531, FP 320 No. 8965, Lot FP 364 No. 11268 kanye naku Lot FP 277 A No. 9120, ungene eSpringburn No. 16651, ujike ubheke eningizimu-ntshonalanga, phezu kwase Springburn No. 11218, Umzumkulu River Lodge No. 18402 kanye nase Trout Brook No. 16342, uwele umfula uMzimkulu, ungene eNew Biggin No. 13390, uhambe ngokulingana nomngcele wase Burnlea No. 15994, Kilmun No. 15096 kanye nase Pudsey No. 15201, udlule idamu iKilmun, phezu kwase Lot FP 286 No. 9848 kanye nase Lot FP 132 No. 8403, ungene ku Coleford No. 7901 kanye nendawo egciniwe iColeford, uwele umfula iNgwangwane , phezu kwase Melissa No. 15627, uwele umfula iNdawana, ungene nase Umkele No. 18380, uphele enhlanganweni yawo nomgwaqo omkhulu u-616 kanye nomgaqo wesifunda u-634 maphakathi nelokishi laseNdawana.

#### Main Road 327: National Road 2-21 - Main Road 59 (DC21)

From its junction with National Road 2-21 near Hluku, proceeding in a general westerly direction over Lot V No. 5530 and Lot 12 Umzimkulwana No. 7890, crossing the Mzimkulwana River, over Lot U No. 5032, passing the Hluku station and crossing the railway line, over Lot C.A. No 5033, Thluku Fells A No. 8024, Eden No. 13559, and Thluku Fells B No. 8018, passing Beckenham, entering Umbono's Location No. 4516, passing through Esikhulu, passing the Salem and Mdulashi Schools, over The Uplands No. 7885 and Winterhoek No. 7609, terminating at its junction with Main Road 59.

Umgwaqo Omkhulu u-327: Umgwaqo kaZwelonke u-2-21 – Umgwaqo Omkhulu u-59 (DC 21)

Usukela enhlanganweni yawo nomgwaqo kaZwelonke u-2-21eduze naseHluku, uqhubeke ubheke entshonalanga phezu kuka Lot V 5530 kanye no Lot 12 Umzimkulwana No. 7890, uwele umfula Mzimkhulwana, phezu kuka Lot U 5032, udlule isiteshi iHluka, uwele ujantshi wesitimela, phezu kuka Lot C.A. No. 5033, Thluku Fells A 8024, Eden 13559, kanye nase Thluku Fells B No. 8018, udlule eBeckenham,ungene ku Umbono's Location No. 4516, udlule indawo yase Esikhulu, udlule izikole uMdulashe nase Salem, phezu kwase The Uplands No. 7885, Winterhoek No. 7609, uphele enhlanganweni yawo nomgwaqo omkhulu u-59.

## Main Road 395: National Road 20/Route 61 – Main Road 3 Section 1 (DC21)

From its junction with National Road 20/Route 61, proceeding in a general north-easterly direction, over Southbroom No. 13471, crossing the Mbizane River, entering Belle Vue No. 7201, changing to a southeasterly direction, entering the Ramsgate Municipal area, passing under the N20, continuing along Marine Drive, changing back to a general north-easterly direction, crossing the Mvutshini, Little Ibilanhlolo and Ibilanholo Rivers, continuing along National Road through Margate and then back along Marine Drive, passing through Manaba Beach, crossing the Vungu River, passing through Uvongo and St. Michael's, crossing the Mhlanga River then passing through Shelly Beach, crossing the Zotsha River then passing through Oslo Beach, crossing the Boboyi River, passing through Mbango, crossing the Mbango River, terminating at its junction with Main Road 3-1.

## Main Road 395: National Road 20/Route 61 - Main Road 3 Section 1 (DC21)

Usukela enhlanganweni yawo nomgwaqo kaZwelonke u20/Route61, uqhubeke ubheke ngase nyakathompumalanga, phezu kwase Southbroom No. 13471, uwele umfula iMbizane, ungene eBelle Vue No. 7201, ujike ubheke eningizimu-mpumalanga, ungene endaweni kamasipala wase Ramsgate, udlule ngaphansi komgwaqo kazwelonke u-20, uqhubeke uhambe no Marine Drive, ujike ubheke ngase nyakatho-mpumalanga, uwele imifula iMvutshini, Little Ibilanhlolo kanye ne Ibilanholo, uqhubeke uhambe ngokulingana nomgwaqo wesifundazwe khona eMargate, uphinde ubuyele ku Marine Drive, udlule eManaba Beach, uwele umfula iVungu, udlule Uvongo kanye nase Michael's, uwele umfula Umhlanga bese udlule eShelly Beach, uwele umfula iZotsha, uunqamule Oslo Beach, uwele umfula iBoboyi, unqamule eMbango, uphele enhlanganweni yawo nomgwaqo omkhulu u3-1.

### Main Road 397: Main Road 237 – District Road 2333 (DC27)

From its junction with Main Road 237 within the Dukuduku Forest Reserve, proceeding in a general southwesterly direction over Dukuduku Wetlands No.17458, passing the Dukuduku area, over Duku No. 14866, reentering Dukuduku Wetlands No.17458, over Dukuduku Research No. 17396, changing to a general southeasterly direction, over Lot U183 No. 13332, Sonika No. 15468, passing the Trig. Beacon No. 25, over Adprop No. 16329, Woodlands No. 16672, Lot U180 No. 13326, Lot U175 No. 12794, again over Adprop No. 16329, crossing the Mfolozi River, terminating at its intersection with District Road 2333 and Local Road 352.

## Umgwaqo Omkhulu u-397: Umgwaqo Omkhulu u-237 – Umgwaqo Wesifunda u-2333 (DC27)

Usukela enhlanganweni yawo noMgwaqo Omkhulu u-237 eDukuduku Forest Reserve, uqhubeke ubheke eningizimu-ntshonalanga phezu kweDukuduku Wetlands No. 17458, udlule indawo yase Dukuduku, phezu kweDuku No. 14866, uphinde ungene eDukuduku Wetlands No. 17458, phezu kweDukuduku Research No. 17396, ujike ubheke enyakatho-mpumalanga, phezu kwa Lot U183 No. 13332, Sonika No. 15468, udlule isikhonkwane No. 25, phezu kwe Adprop No. 16329, uwele umfula iMfolozi, uphele enhlanganweni yawo noMgwaqo Wesifunda u-2333 noMgwaqo Wangaphakathi u-352.

## Main Road 416: National Road 2-21 - Main Road 5-1 (DC43)

From its junction with National Road 2-21 near Manuber, proceeding in a general north-easterly direction over Stafford No. 4530, Frontier No. 14111, Droefheids Bron No. 18213, Seven Fontein No. 18214, entering the Riet Vlei Commonage, passing the Rietvlei Hospital School, passing Bontrand and Rietvlei, crossing the Donkerhoekspruit, over Bult Fontein No. 18269 and Zamenkomst No. 18261, over Enfundwene No. 18262 and Ibisi Kululwa No. 18259, crossing the Bisi River, entering Nooitgedacht No. 18254, passing the Mlozana School, over Bossen Fontein No. 18253, entering Entembeni No. 18240, passing Hlalemtini, again over Entembeni No. 18239, and again over Winter Hoek No. 18240, The Highlands No. 18227, Driefontein No. 18226, over The Highlands No. 18227 twice more, entering Clydesdale No. 18233, passing through Clydesdale, passing the Clydesdale School, again over Clydesdale No. 18233, over E'Buta No. 18224, entering Umzimkulu, terminating at the left bank of the Mzimkulu River and its intersection with Main Road 5-1.

## Umgwaqo Omkhulu u-416 – Umgwaqo wesindazwe u-2-21 – Umgwaqo omkhulu u-5-1 (DC43)

Usukela enhlanganweni yawo nomgwaqo wesifundazwe u2-21 eduze nase Manuber, uqhubeke ubheke enyakatho-mpumalanga phezu kwase Stafford No. 4530, Frontier No. 14111, Droefheids Bron No. 18213, Seven Fontein No. 18214, ungene kwikhaphelo lase Rietvlei, udlule isikole iRietvlei Hospital, udlule eBontrand nase Rietvlei, udlule eDonkerhoekspruit, phezu kwase Bult Fontein No. 18269 kanye nase Zamenkomst No. 18261, phezu kwase Enfundwene No. 18262 nase Ibisi Kululwa No. 18259, uwele umfula iBisi, ungene eNooitgedacht No. 18254, udlule isikole iMlozana, phezu kwase Bossen Fontein No. 18253, ungene eNtembeni No. 18239, uphinde phezu kwase Winter Hoek No. 18240, The Highlands No. 18233, Driefontein No. 18226, uphinde phezu kwase The Highlands No. 18227, ungene eClydesdale No. 18222, unqamule eClydesdale, udlule isikole iClydesdale , uphinde udlule phezu kwase Clydesdale No. 18233, phezu kwase E'Buta No. 18224, ungene e-Umzimkulu, uphele osebeni lwangakwesobunxele somfula uMzimkulu kanye nenglangano yomgwaqo omkhulu u5-1.

## Main Road 417: Harding - Main Road 416 (DC43)

From its junction with National Road 2-21 near Harding, proceeding in a general north-easterly direction over Harding Townlands, entering Deepdale Grange No. 18280, passing through Deepdale, changing to a general north-westerly direction, over Uitkyk No. 18279, crossing the Magogo River, over Stryd Fontein No. 18274, running along the common boundary of Groot Verlanger No. 18273, Sondaba 22 No. 534 (Unalienated State Land) and Jagershope No. 18270, passing the Mahobe Mission Station and Mahobe School, entering Bult Fontein No. 18269, crossing the Mahobe River, terminating at its junction with Main Road 416 south of Zamenkomst.

## Umgwaqo Omkhulu u-417: Harding – Umgwaqo Omkhulu u-416 (DC43)

Usukela enhlanganweni yawo nomgwaqo wesifundazwe u-2-21 eduze nase Harding, uqhubeke ubheke ngase nyakatho-mpumalanga phezu kwase Harding Townlands, ungene eDeepdale Grange No. 18280, udlule eDeepdale, ujike ubheke ngase nyakatho-ntshonalanga, phezu kwase Uitkyk No. 18279, uwele umfula uMagogo, phezu kwase Stryd Fontein No. 18274, uhambe ngokulingana nomngcele wase Groot Verlanger No. 18273, Sondaba 22 No. 534 (Unalienated State Land) kanye nase Jagershope No. 18270, udlule iMahobe isiteshi kanye nesikole iMahobe, ungene eBuilt Fontein No. 18269, uwele umfula iMahobe, uphele enhlanganweni yawo nomgwaqo omkhulu u-416 ngase Ningizimu yase Zamenkomst.

## On-Line Main Road 420: Main Road 420 - Local Road 1364 DC25)

From its junction with Main Road 420, proceeding in a southerly direction over Zandspruit No. 162 and Eenkantlangs No. 47, passing the Odoland School, changing to a general south-westerly direction, over Waterval No. 148, crossing the Buffalo River, running along the common boundary of Kent No. 7935 and Surry No. 7936, terminating at its intersection with Local Roads 1364 and 2633.

## Umgwaqo Omkhulu ohlongozwayo u-420: Umgwaqo Omkhulu u-420 – Umgwaqo Wangaphakathi u-1364 (DC25)

Usukela enhlanganweni yawo nomgwaqo omkhulu u-420, uqhubeke ubheke eningizimu phezu kwase Zandspruit No. 162 kanye nase Eenkantlands No. 47, udlule isikole i-Odoland, ujike ubheke ngase ningizimuntshonalanga, phezu kwase Waterval No. 148, uwele umfula iBuffalo, uhambe ngokulingana nomngcele wase Kent No. 7935 kanye nase Surry No. 7936, uphele enhlanganweni yawo nomgwaqo Wangaphakathi u-1364 kanye no-2633.

### Main Road 430: Bredasfontein – Georgedale (DC22 & DM)

From its junction with Main Road 489 near Bredasfontein, proceeding in a general north-easterly direction, over Breda's Fontein No. 1130, passing the Trig. Beacon No. 310, over Grovehurst Park No. 15578, passing the Silverton School, over Woody Glen No. 1247, through the Mophela township, passing the Trig. Beacon No. 308, crossing the Mlazi River, through the Sankontshe township, over Uitkomst and Doornrug No. 852, terminating at its junction with Main Road 385 near Georgedale.

## Umgwaqo Omkhulu u-430: Bredasfontein –Georgedale (DC22 & DM)

Usukela enhlanganweni yawo nomgwaqo omkhulu u-489 eduze nase Bredasfontein, uqhubeke ubheke enyakatho-mpumalanga, phezu kwase Breda's Fontein No. 1130, udlule iskhonkwane No. 310, phezu kwase Grovehurst Park No. 11578, udlule isikole iSilverton, phezu kwase Woody Glen No. 1247, unqamule ilokishi iMophela, udlule isikhonkwane No. 308, uwele umfula uMlazi, unqamule ilokishi iSankontshe, phezu kwase Uitkomst and Doornrug No. 852, uphele enhlanganweni yawo nomgwaqo Omkhulu u-385 eduze neGeorgedale.

#### Main Road 435: Main Road 522 Section 2 - Ndumo Game Reserve Boundary (DC27)

From its junction with Main Road 522-2 near the Amaqhawe School, proceeding in a north-easterly direction over Lake View No. 14929 and Makane's Drift No. 14563, changing to a north-westerly direction, passing the Makhana School and the Nomaneni dam, proceeding along the common boundary of Mzigi No. 14931 and Ndumu A No. 13147, changing to a north-easterly direction, over Wisteria No. 13122 and Ndumu A No. 13147, crossing the Ngwavuma River, over Ndumu No. 9714, passing the Ndumu Clinic and the St Philips School, again over Ndumu A No. 13147 and then over Ndumu South No. 16455, terminating at the southern boundary of the Ndumo Game Reserve.

# Umgwaqo Omkhulu u-435: Umgwaqo Omkhulu u-522 Isigaba 2 – Umngcele iNdumo Game Reserve (DC27)

Usukela enhlanganweni yawo nomgwaqo Omkhulu u-522-2 eduze nesikole Amaqhawe, uqhubeke ubheke enyakatho-mpumalanga phezu kwase Lake View No. 14929 nase Makane's Drift No. 14563, ujike ubheke enyakatho-ntshonalanga, udlule isikole iMakhana kanye nedamu iNomaneni, uqhubeke uhambe emngceleni ophakathi kwase Mzigi No. 14931 nase Ndumu A No. 13147, ujike ubheke enyakatho-mpumalanga, phezu kwase Wisteria No. 13122 kanye nase Ndumu A No. 13147, uwele umfula iNgwavuma, phezu kwase Ndumu No. 9714, udlule umtholampilo iNdumu kanye nesikole iSt. Philips, phezu kwase Ndumu South No. 16455, uphele ngase ningizimu yomngcele wase Ndumo Game Reserve.

#### Main Road 487: Main Road 219 – Main Road 52-2 (DC26)

From its junction with Main Road 219 near Swart Mfolozi, proceeding in a general south-easterly direction over Ekuhlengeni No. 701, over Christinasdal No. 480, crossing the Mpongoza River, over Smeertouw No. 297, passing the Siyaphambili School, over Uitkyk No. 743, Dampoort No. 17598, Langverwacht No. 476, Boschhoek No. 489, Erindale No. 809, entering the Reserve No. 20 No. 15840, passing Ceza Mission and the Ceza Hospital, passing the Mnyamana School, crossing the Vungu River, passing the Magqezulana School, crossing the Ntambonde and Black Mfolozi Rivers, entering the Reserve No. 12 No. 15832, back into the Reserve No. 20 No. 15840, terminating at its junction with Main Road 52-2 just east of the Mbhekamuzi River.

## Umgwaqo Omkhulu u-487: Umgwaqo Omkhulu u-219 – Umgwaqo Omkhulu u-52-2 (DC26)

Usukela enhlanganweni yawo nomgwaqo omkhulu u-219 eduze nase Swart Mfolozi, uqhubeke ubheke eningizimu-mpumalanga phezu kase Ekuhlengeni No. 701, phezu kwase Christianasdal No. 480, uwele umfula uMpongoza, phezu kwase Smeertouw No. 297, udlule isikole iSiyaphambili, phezu kwase Uitkyk No. 743, Dampoort No. 17598, Langvarwacht No. 476, Boschhoek No. 489, Erindale No. 809, ungene kUreserve No. 20 No. 15840, udlule iMission kwaCeza kanye neSibhedlela, udlule isikole iMnyamana, uwele umfula iVungu, udlule isikole iMagqezulana, uwele imifula iNtambonde kanye neBlack Mfolozi, ungene ku Reserve No. 12 No. 15832, ubuyele kuReserve No. 20 No. 15840, uphele enhlanganweni yawo nomgwaqo omkhulu u 52-2 ngasempulanga yomfula uMbhekamuzi.

## Main Road 494: Main Road 517 - Main Road 425 (north) (DC28)

From its junction with Main Road 517 near the south-eastern side of the water works at the western boundary of the Nseleni Township, proceeding in a general north-westerly direction, over Reserve No. 5 No. 15824, crossing over a railway line, entering Mhlana No. 16922, passing the Sibonokuhle and Lubana Schools, crossing Main Road 425 (south), passing through the Mabuyeni area, passing the Balondo School, passing the Cwaka Dam, crossing the Mtebeni River, changing to a general northerly direction, crossing underneath the railway line, changing to a general north-easterly direction, passing the Dondotha School and Dondotha Clinic, crossing the Msunduzi River, passing the Gijimana and Soya Schools, changing to a general easterly direction, passing the Enhlabosini and New Patane Schools, terminating at its junction with Main Road 425 (north).

**Umgwaqo Omkhulu u-494: Umgwaqo Omkhulu u-517 – Umgwaqo Omkhulu u-425 (nyakatho) (DC28)** Usukela enhlanganweni yawo noMgwaqo Omkhulu u-517 eduze ne ningizimu-mpumalanga nesikhumulo sokuhlanza amanzi emngceleni osensthonalanga nelokishi iNseleni, uqhubeke ubheke enyakathontshonalanga, phezu kuka-Reserve No. 5 No. 15824, uwele ujantshi wesitimela, ungene eMhlana No. 16922, udlule izikole iSibonokuhle ne Lubana, uwele Umgwaqo Omkhulu u-425 (ningizimu), udabule indawo yaseMabuyeni, udlile isikole iBalondo, udlule idamu iCwaka, udlule umfula iMtebeni, ujike ubheke enyakatho, uwele ngaphansi kukajantshi wesitimela, ujike ubheke enyakatho-mpumalanga, udlule isikole iDondotha nomtholampilo iDondotha, udlule umfula uMsunduzi, udlule izikole iGijimana neSoya, ujike ubheke empumalanga, udlule izikole i-Enhlabosini ne New Patane, uphele enhlanganweni yawo noMgwaqo Omkhulu u-425 (nyakatho).

Main Road 517: National Road 2 Section 29 - Main Road 494 (DC28)

From its intersection with National Road 2-29 and Main Road 231, proceeding in a general northerly direction, over Erf. No. 11472 of Richards Bay, Enseleni No. 15406, Unalienated State Land, entering Lot K26 No. 12453, crossing and then running alongside the Mposa River, changing to a general north-westerly direction, passing through Nseleni, passing the Nseleni Clinic, terminating at its junction with Main Road 494 at the western boundary of the Nseleni Township at the south-eastern side of the water works.

## Umgwaqo Omkhulu u-517: Umgwaqo kaZwelonke 2 Isigaba 29 – Umgwaqo Omkhulu u-494 (DC28)

Usukela enhlanganweni yawo noMgwaqo kaZwelonke u-2-29 noMgwaqo Omkhulu u-231, uqhubeke ubheke enyakatho, phezu kuka Erf No. 11472 eRichards Bay, Enseleni No. 15406, Umhlaba wezwe ongabiwe, ungene ku Lot K26 No. 12453, uwele bese uhambisane numfula iMposa, ujike ubheke enyakathontshonalanga, udlule eNseleni, udlule umtholampilo iNseleni, uphele enhlanganweni yawo noMgwaqo Omkhulu u-494 emngceleni osentshonalanga welokishi iNseleni eningizimu-mpumalanga nasikhumulo sokuhlanza amanzi.

#### Main Road 520: Uplands – Valley Vista (DC21)

From its junction with Main Road 200 (north) near Uplands, proceeding in a general south-westerly direction over The Uplands No. 8567 and Hoheluft No. 14136, Wheatlands B No. 11019, Wheatlands A No. 9139, Oatlands B No. 7199 re-entering Wheatlands B No. 11019, changing to a general south-easterly direction, over Oatlands A No. 7187, Beedale No. 6325, Briar Glen B No. 7769 and Briar Glen E No. 7805, enters Waldheim No. 6922, terminating at its junction with Main Road 200 (south) near Valley Vista.

#### Umgwaqo Omkhulu u-520: Uplands – Valley Vista (DC21)

Usukela enhlanganweni yawo nomgwaqo omkhulu u200 (enyakatho) eduze kwase Uplands, uqhubeke ubheke ngase ningizimu-ntshonalanga phezu kwase The Uplands No. 8567, eHoheluft No. 14136, eWheatlands No. 11019, A No. 9139, Oatlands B No. 7199, uphinde ungene eWheatlands B No. 11019, ujike ubheke eningizimu-mpumalanga, phezu kwase Oatlands A No. 7187, Beedale No. 6325, Briar Glen B No. 7769 nase Briar Glen E No. 7805, ungene eWaldheim No. 6922, uphele enhlanganweni yawo nomgwaqo omkhulu u-200 (eningizimu) eduze kwase Valley Vista.

## Main Road 601-1: Kokstad - Main Road 750 (DC43)

From its intersection with Main Road 609 and The Avenue within Kokstad, proceeding in a general northeasterly direction, passing the Mount Currie and Nomzamo Schools, over Bad Fontein No. 241, over Assaburg No. 246, Seven Fountains No. 341, The Farm No. 244, changing to a general northerly direction, entering Mooi Meisjes Fontein No. 213, over Modderfontein No. 211, entering Brand Fontein No. 202, running along the common boundary of Brand Fontein No. 202 and Silver Oaks No. 350, and alongside the railway line, entering Build-Fontein No. 164, passing Ettrick station, crossing the railway line and the Mzintlava River, over Bad Fontein No. 159, crossing the Mzintlava River again, entering Bloem-Fontein No. 153, passing Newmarket station, crossing the railway line, over Vlei Draai No. 126, entering Franklin No. 122, changing to a general easterly direction, crossing the railway line twice more, passing Franklin and Franklin station, crossing the Mzintlava River, entering Wagner's Kraal No. 124, passing Huntley School, over Spitz-Kop No. 125, Poortje No. 18176, and Hout Bosch Fontein No. 18175, terminating at its junction with Main Road 750.

## Umgwaqo Omkhulu u-601-1: Kokstad – Umgwaqo Omkhulu u-750 (DC 43)

Usukela enhlanganweni yawo nomgwaqo omkhulu u-609 kanye no Avenue maphakathi neKokstad, uqhubeke ubheke enyakatho-mpumalanga, udlule izikole iMount Currie kanye neNomzamo, phezu kwase Bad Fontein No. 241, phezu kwase Assaburg No. 246, Seven Fountains No. 341, Farm No. 244, ujike ubheke enyakatho, ungene eMooi Meisjes Fontein No. 213, phezu kwase Modderfontein No. 211, ungene eBrand Fontein No. 202, uhambe ngokulingana nomngcele wase Brand Fontein No. 202 kanye nase Silver Oaks No. 350, ugudle ulayini wesitimela, ungene eBuild-Fontein No. 164, udlule isiteshi e-Ettrick, uwele ujantshi wesitimela kanye nomfula uMzintlaya, phezu kwase Bad Fontein No. 159, uphinde uwele umfula uMzintlanya, ungene ku Bloem-Fontein No 153, udlule eNewmarket esiteshini, uwele ujantshi wesitimela kabili futhi, udlule eFranklin kanye nesiteshi iFranklin, uwele umfula uMzintlaya, ungene eWagner's Kraal No. 124, udlule isikole Huntley, phezu kwase Spitz-Kop No. 125, Poortjie No. 18176 kanye nase Hout Bosch Fontein No. 18175, uphele enhlanganweni yawo nomgwaqo omkhulu u-750.

#### Main Road 601-2: Main Road 750 - Umzimkulu (DC43)

From its junction with Main Road 750, proceeding in a general north-easterly direction, over Nieuw Dorp No. 18160, crossing the Upper Bisi River, over Clifton No. 18162 and Bantam No. 18155, crossing the Upper Bisi River again, entering Schoonhoven No. 18154, changing to a general easterly direction, over Niez Hout Fontein No. 18205, back over Schoonhoven No. 18154 and re-entering Niez Hout Fontein No. 18205, over

Lourdes No. 18137, Ibisi No. 18165, re-entering Lourdes No. 18137, passing the Thembalihle School, passing the Emaus Schools, over Imvubukazi No. 533, entering Mountain Home No. 18222, over Bezweni No. 18223, back over Mountain Home No. 18222, over Mehluana No. 18230, entering Umzimkulu, crossing the Mlambonja River, terminating at its junction with Main Road 416 within Umzimkulu.

#### Umgwaqo Omkhulu u-601-2: Umgwaqo Omkhulu u-750 - Umzimkhulu (DC43)

Usukela enhlanganweni yawo nomgwaqo omkhulu u-750, uqhubeke ubheke enyakatho-mpumalanga, phezu kwase Nieuw Dorp No. 18160, uwele umfula i-Upper Bisi, phezu kwase Clifton No. 18162 kanye nase Bantam No. 18155, uphinde uwele umfula i-Upper Bisi, ungene eSchoonhoven No. 18154, ujike ubheke empumalanga, phezu kwase Niez Hout Fontein No. 18205, uphindele phezu kwase Schoonhoven No. 18154, uphinde ungene eNiez Hout Fontein No. 18205, phezu kwase Lourdes No. 18137, Ibisi No. 18165, uphinde ungene eLourdes No. 18137, udlule isikole iThembalihle, udlule izikole i-Emaus, phezu kwase Imvubukazi No. 533, ungene eMountain Home No. 18222, phezu kwase Bezweni No. 18223, ubuyele phezu kwase Mountain Home No. 18222 nase Mehluana No. 18230, ungene e-Umzimkulu, uwele umfula uMlambonja, uphele enhlanganweni yawo nomgwaqo omkhulu u-416 maphakathi nawo Umzimkhulu.

#### Main Road 602: Main Road 601-1 – Ngwangwane River (DC43)

From its junction with Main Road 601-1, proceeding in a general north-easterly direction over Wagners Kraal No. 124, Glen Locky No. 123, Llewellyn No. 330, along the common boundary of Llewellyn No. 330, New Wales No. 18159, and Llewellyn No. 95, passing the Zibukeli School, over Arnolds No. 94, entering Malenge No. 530, passing the Hilltop School, passing Hilltop, crossing the Nxumeni River, passing through Kwa-Dulathi and Komkhulu, over New Insikeni No. 515, passing through Intsikeni, passing the Entsikeni School, over the Intsikeni Trading Site No. 18284, crossing the Malenge River, entering Umzimkhulu No. 519, crossing the railway line, passing the Gongolulua Station, passing Sidikidini, crossing the railway line twice at Enyanisweni, passing the Enyanisweni School and the Tutu Station, entering Riverside No. 18127, crossing the railway line again at Riverside Station, changing to a south-easterly direction, entering Dumakude No. 516, passing the Riverside Clinic, terminating at its junction with P8-3 at the left bank of the Ngwangwane River.

## Umgwaqo Omkhulu u-602: Umgwaqo Omkhulu u-601-1 – Umfula iNgwangwane (DC43)

Usukela enhlanganweni yawo nomgwaqo omkhulu u-601-1 uqhubeke ubheke enyakatho-mpumalanga phezu kwase Wagners Kraal No. 18159, Glen Locky No. 123, Llewellyn No. 330, igudle umngcele wase Llewellyn No. 330, New Wales No. 18159 kanye nowase Llewellyn No. 95, udlule isikole iZibukeli, phezu kwase Arnolds No. 94, ungene eMalenge No. 530, udlule isikole iHilltop, uwele umfula iNxumeni, unqamule phakathi kwa-Dulathi naKomkhulu, phezu kwase New Intsikeni Trading Site No. 18284, udlule indawo Intsikeni, udlule isikole Entsikeni, phezu kwase Intsikeni Trading Site No. 18284, uwele umfula iMalenge, ungene ku Umzimkhulu No. 519, uwele ujantshi wesitimela, udlule isiteshi iGongolulua, udlule eSidikidini, uwele ujantshi uphindelela Enyanisweni udlule isikole iNyanisweni kanye nesiteshi iTutu, ungene ku Riverside No. 18127, uphinde uwele ujantshi esiteshini iRiverside, ujike ubheke eningizimu-mpumalanga, ungene ku Dumakude No. 516, udlule umtholampilo iRiverside, uphele enhlanganweni yawo nomgwaqo omkhulu u-8-3 osebeni lwesinxele lomfula iNgwangwane.

#### Main Road 604: KwaZulu-Natal border – Main Road 603 (DC43)

From the KwaZulu-Natal border, where it starts on the left bank of the Mzimvubu River, proceeding in a general easterly direction over Springfontein No. 112 and Reuben No. 108, entering Rietspruit No. 318, crossing the KuNomgolokodlela River, passing Rietspruit, entering Groen Vlei No. 81, passing the Ntambanane School and Falconer, crossing the Riet River, passing the Groenvlei Irrigation Dam, over Vaal Fontein No. 82 and Woods Ville No. 104, passing Woodsville, entering Riet-Kuil No. 103, terminating at its intersection with Main Road 603 at Swartberg.

### Umgwaqo Omkhulu u-604: Umngcele waKwaZulu-Natali – Umgwaqo Omkhulu u-603 (DC43)

Usukela kumngcele waKwaZulu-Natali, lapho uqala osebeni olungakwesobunxele komfula iMzimvubu, uqhubeke ubheke empumalanga phezu kwe-Springfontein No. 112 ne Reuben No. 108, ungene eRietspruit No. 318, uwele umfula iKuNomgolokodlela, udlule eRietspruit, ungene eGroen Vlei No. 81, udlule isikole iNtambanane ne-Falconer, uwele umfula iRiet, udlule idamu lokuchelela iGroenvlei, phezu kwe-Vaal Fontein No. 82 ne Woods Ville No. 104, udlule iWoodsville, ungene eRiet-Kuil No. 103, uphele enhlanganweni yawo noMgwaqo Omkhulu u-603 eSwartberg.

## Main Road 606: KwaZulu-Natal border - Main Road 604 (DC43)

From the KwaZulu-Natal border, where it starts at the common boundary of Elton No. 17194 and Springfontein No. 112 near New Amalfi, proceeding in a general northerly direction over Springfontein No. 112, crossing the Riet River, terminating at its junction with Main Road 604.

#### Umgwaqo Omkhulu u-606: Umngcele wakwaZulu-Natali – Umgwaqo Omkhulu u-604 (DC43)

Usukela kumngcele wakwaZulu-Natali, lapho uqala khona kumngcele ophakathi kwe-Elton No. 17194 ne Springfontein No. 112 eduze nase New Amalfi, uqhubeke ubheke enyakatho phezu kweSpringfontein No. 112, uwele umfula iRiet, uphele enhlanganweni yawo noMgwaqo Omkhulu u-604.

#### Main Road 607: KwaZulu-Natal border – Main Road 603 (DC43)

From the KwaZulu-Natal border, where it starts on the common boundary of Bultfontein No. 114 and Middel-Water No. 115, proceeding in a north-easterly direction over Middel-Water No. 115, entering Bok Fontein No. 116, crossing the Riet River, passing Bokfontein, changing to an easterly direction, over Pram Berg No. 17019, entering Deep-Fontein No. 118, passing Braeside, changing to a north-easterly direction, over Heartebeeste Fontein No. 119, terminating at its junction with Main Road 603 near the St. Elizabeth School.

## Umgwaqo Omkhulu u-607: Umngcele wakwaZulu-Natali – Umgwaqo Omkhulu u-603 (DC43)

Usukela kumngcele waKwaZulu-Natali, lapho uqala emngceleni ophakathi kweBultfontein No. 114 ne Middel-Water No. 115, uqhubeke ubheke enyakatho-mpumalanga phezu kweMiddel-Water No. 115, ungene eBok Fontein No. 116, uwele umfula iRiet, udlule eBokfontein, ujike ubheke empumalanga, phezu kwePram Berg No. 17019, ungene eDeep-Fontein No. 118, udlule eBraeside, ujike ubheke enyakatho-mpumalanga, phezu kweHeartebeeste Fontein No. 119, uphele enhlanganweni yawo noMgwaqo Omkhulu u-603 eduze nesikole i-St Elizabeth.

### Main Road 609: KwaZulu-Natal border – National Road 2 Section 21 (DC43)

From the KwaZulu-Natal border, where it starts from the common boundary of Strydfontein No. 189 and Diepfontein No. 192, proceeding in a general south-easterly direction over Diepfontein No. 192 and Tiger Hoek No. 193, entering Olie Fontein No. 218, passing Oliefontein, entering Weltevrede No. 217, passing the Rustfontein School, over Rust Fontein No. 234 and Donkerhoek No. 216, entering Stryd-Kop No. 235, passing the Strydkop and Yonaroo Dams, running alongside the Droewig River, over Wonder Heuwel No. 263, entering Greenlands No. 17208, changing to a general easterly direction, passing Greenlands, over Klein-Riet-Spruit No. 259, entering Tweefontein No. 239, crossing the Droewig River, passing Muddy Waters, entering the Kokstad TLC, passing the Kokstad Prison, passing the Kokstad College, changing to a general south-easterly direction, passing the Kokstad Junior School and St. Patricks College, exiting the Kokstad TLC, crossing the railway line and the Mzintlava River, entering Koppies Kraal No. 289, passing Hamewith, terminating at its junction with National Road 2-21.

# Umgwaqo Omkhulu u-609: Umngcele WaKwaZulu-Natali - Umgwaqo KaZwelonke 2 Isigaba 21 (DC43)

Usukela kumngcele waKwaZulu Natali, lapho uqala emngceleni ophakathi kweStrydfontein No. 189 ne Diepfontein No. 192, uqhubeke ubheke eningizimu-mpumalanga phezu kwe Diepfontein No. 192 ne Tiger Hoek No. 193, ungene e-Olie Fontein No. 218, udlule e-Oliefontein, ungene eWeltevrede No. 217, udlule isikole iRustfontein, phezu kweRust Fontein No. 234 ne Donkerhoek No. 216, ungene eStryd-Kop No. 235, udlule amadamu iStrydkop neYonaroo, uhambisane nomfula iDroewig, phezu kweWonder Heuwel No. 235, ungene eGreenlands No. 17208, ujike ubheke empumalanga, udlule eGreenlands, phezu kwe Klein-Riet-Spruit No. 259, ungene eTweefontein No. 239, uwele umfula iDroewig, udlule eMuddy Waters, eKokstad TLC, udlule ijele laseKokstad, udlule ikolishi laseKokstad, ujike ubheke eningizimu-mpumalanga, udlule izikole iKokstad ne St. Patricks College, uphume eKokstad TLC, uwele ujantshi wesitimela nomfula iMzintlava, ungene e Koppies Kraal No. 289, udlule eHamewith, uphele enhlanganweni yawo noMgwaqo kaZwelonke u-2-21.

#### Main Road 616: Main Road 316-2 – Main Road 320 and District Road 634 (DC43)

From its intersection with Main Road 316-2 and Main Road 603 near Kingscote, proceeding in a general north-easterly direction, over Kingscote No. 31 and Clifton No. 10, passing Clifton, over Belfast No. 9, entering Umkele No. 18380, terminating at its junction with Main Road 320 and District Road 634.

# Umgwaqo Omkhulu u-616: Umgwaqo Omkhulu u-316-2 – Umgwaqo Omkhulu u-320 nomgwaqo Wesifunda u-634 (DC43)

Usukela enhlanganweni yawo nemigwaqo emikhulu u-316-2 beno 603 eduze nase Kingscote, uqhubeke ubheke enyakatho-mpumalanga, phezu kwase Kingscote No. 31 kanye nase Clifton No. 10, udlule eClifton, phezu kwase Belfast No. 9, ungene ku Umkele No. 18380, uphele enhlanganweni yawo nomgwaqo omkhulu u-320 kanye nomgwaqo Wesifunda u-634.

Main Road 728: Main Road 197-3 – Main Road 118 (DM, DC21, DC22)

From its junction with Main Road 197-3 near Umgababa, proceeding in a general north-westerly direction over the Umnini Location No. 1788, passing the Umnini School and the Trig. Beacon No. 91, over the Ifumi Mission Reserve No. 5532, passing the Amazibu School, entering Lot N No. 4691, passing through Mfume, passing the Imfume Ingqalabutho School, re-enters the Ifume Mission Reserve No. 5532, passing the Mfume Clinic, enters the Umlazi Location No. 4676, crossing the Tenjane River, passing the Samuel Mkhize and Ndaya Schools, the Trig. Beacon No. 175, and Vumelethu School, crossing the iNgolela River, changing to a general northerly direction, crossing the Lovu River, passing the Gulube School, over Dromore C No. 3863, Tyrone No. 2237, Runnymede No. 14797, enters Fairfield No. 1809, terminating at its junction with Main Road 118.

## Umgwaqo Omkhulu u-728: Umgwaqo Omkhulu u-197-3 - Umgwaqo Omkhulu u-118 (DM, DC 21, DC 22)

Usukela enhlanganweni yawo nomgwaqo omkhulu u-197-3 eduze nase Umgababa, uqhubeke ubheke enyakatho-ntshonalanga, phezu kuka Umnini Location No. 1788, udlule isikole Umnini kanye nesikhonkwane No 91, phezu kwase Ifumi Mission Reserve No. 5532, udlule isikole Amazibu , ungene ku Lot N No. 4691, udlule eMfume, udlule isikole Imfume Ingqalabutho, uphinde ungene ku Ifume Mission Reserve No. 5532, udlule umtholampilo iMfume, ungene ku Umlazi Location No. 4676, uwele umfula iTenjane, udlule izikole uSamuel Mkhize kanye noNdaya, udlule isikhonkwane No. 175 kanye nesikole iVumelethu, uwele umfula iNgolela, ujike ubheke enyakatho, uwele umfula iLovu, udlule isikole iGulube, phezu kwase Dromore C No. 3863, Tyrone No. 2237, Runnymede No. 14797, ungene eFairfield No. 1809, uphele enhlanganweni yawo nomgwaqo omkhulu u-118.

#### Main Road 747: Mpande's Grave – Opathe Nature Reserve (DC26)

From its junction with Main Road 52-1 in the vicinity of Mpande's Grave, proceeding in a general southwesterly direction over the Reserve No. 20 No. 15840, crossing the railway line and the Siza River, passing the Maqhingendoda School, crossing the Ndlovana and White Mfolozi Rivers, over Overvloed No. 724, terminating at the common boundary of Overvloed No. 724 and the Opathe Nature Reserve.

## Umgwaqo Omkhulu u-747: Ithuna lika Mpande - Opathe Nature Reserve (DC26)

Usukela enhlanganweni yawo nomgwaqo omkhulu u-52-1 bude buduze nethuna lika Mpande, uqhubeke ubheke eningizimu-ntshonalanga phezu kwe-Reserve No. 20 No. 15840, uwele ujantshi wesitimela kanye nomfula iSiza, udlule isikole iMaqhingendoda, uwele imifula iNdlovana kanye noMfolozi Omhlophe, phezu kwase-Overvloed No. 724, uphele emngceleni ophakathi kwe-Overvloed No. 724 kanye ne-Opathe Nature Reserve.

### Main Road 749: Main Road 601-2 - Ngwangwane River (DC43)

From its intersection with Main Road 601-2 within Umzimkulu, proceeding in a general north-westerly direction, over Bezweni No. 18223, crossing the Mvubukazi and Nyenyezi Rivers, entering Umfulamhle No. 523, over Mfulamuhle Trading Site No. 18287, crossing the Mfulamhle River, over Cabane No. 513, crossing the Cabane River, over Cabane Trading Site No. 18286, again over Cabane No. 513, entering Dumakude No. 516, passing the St Michael's School, passing the Dumakude and Antioch Schools, over Nomcebo No. 18133, again over Dumakude No. 516, crossing the Thonjeni River, changing to a general westerly direction, passing through the Korinte area, crossing the railway line, terminating at its junction with Main Road 602 near the Ngwangwane River.

## Umgwaqo omkhulu u-749: Umgwaqo omkhulu u-601-2 - Ngwangwane River (DC43)

Usukela enhlanganweni yawo nomgwaqo omkhulu u-601-2 maphakathi nase Umzimkhulu, uqhubeke ubheke enyakatho-ntshonalanga, phezu kwase Bezweni No. 18223, uwele imifula iMvubukazi kanye neNyembezi, ungene ku Umfulamahle No. 523, phezu kwase Mfulamhle Trading Site No. 18287, uwele umfula uMfulamhle, phezu kwase Cabane No. 513, ungene eDumakude No. 516, udlule isikole iSt Michael's, udlule izikole i-Dumakude kanye neAntiock, phezu kwase Nomcebo No. 18133, uphinde phezu kwase Dumakude No. 516, uwele umfula iThonjeni, ujike ubheke ngase ntshonalanga, unqamule eKorinte, uwele ujantshi wesitimela, uphele enhlanganweni yawo nomgwaqo omkhulu u-602 eduze nomfula iNgwangwane.

## Main Road 750: National Road 2-21 – Watersmeet (DC43)

From its junction with National Road 2-21, proceeding in a general north-easterly direction, over Ingeli No. 18210, crossing the Beestekraal River, over Langgewacht No. 18208, over Klipspruit No. 18207, crossing the Mbumba River, over Rust Fontein No. 18204, running alongside the Mbumba River, entering Readsdale No. 18203, changing to a general north-westerly direction at Readsdale, over Oxton No. 18197, Wakeford No. 18196, Krom Draai No. 18195, Twee Fontein No. 18198, Bloemfontein No. 18194, Glendura No. 18193 and Mealie Fontein No. 18188, over Stryd Fontein No. 18189, entering Vlak Plaats No. 18179, passing the Brandwood School, crossing the Little Bisi River, entering Tiger Hoek No. 18170, through Engunjini, passing

the Sizakancane School, over Inkanyezi No. 18172, Jantjes Fontein No. 18173, Hout Bosch Fontein No. 18175 and Nieuw Dorp No. 18160, crossing the Upper Bisi River, over Mbuyiselo No. 18161 and Bantam No. 18155, passing the Sawmill, over New Wales No. 18159, passing the Singisi Station, crossing the railway line, entering Llewellyn No. 95, terminating at its junction with Main Road 602 near Watersmeet.

## Umgwaqo Omkhulu u-750: Umgwaqo kaZwelonke u-2-21 - Watersmeet (DC43)

Usukela enhlanganweni yawo nomgwaqo kaZwelonke u-2-21, Uqhubeke ubheke ngasenyakathompumalanga, phezu kwase Ingeli No. 18210, uwele umfula iBeestekraal, phezu kwase Langgewacht No. 18208, phezu kwase Klipspruit No. 18207, uwele umfula uMumba, phezu kwase Rust Fontein No. 18204, uhambe ngokulingana nomfula uMumba, ungene eReasdale No. 18203, ujike ubheke ngasenyakathontshonalanga eReadsdale, phezu kwase Oxton No. 18197, Wakeford No. 18196, Krom Draai No. 18195, Twee Fontein No. 18198, Bloemfontein No. 18194, Glendura No. 18193 kanye nase Mealie Fontein No. 18179, phezu kwase Stryd Fontein No. 18196, ungene eVlak Plaats No. 18179, udlule isikole iBrandwood, uwele umfula iBisi, ungene eTiger Hoek No. 18170, udlule eNgunjini, udlule isikole iSizakancane, phezu kwase Inkanyezi No. 18172, Janties Fontein No. 18173, Hout Bosch Fontein No. 18161 kanye nase Bantam No. 18155, udlule eSawmill, phezu kwase New Wales No. 18159, udlule isiteshi iSingisi, unqamule ujantshi wesitimela, ungene eLlewellyn No. 95, uphele enhlanganweni yawo nomgwaqo omkhulu u-602 eduze kwase Watersmeet.

## Main Road 751: Main Road 728 – Main Road 739 (DC21, DC22)

From its junction with Main Road 728, proceeding in a general south-easterly direction, over the Umlazi Location No. 4676, crossing the Mkomazi River, entering Mbhele No. 16581, terminating at its junction with Main Road 739.

**Umgwaqo Omkhulu u-751: Umgwaqo Omkhulu u-728 – Umgwaqo Omkhulu u-739 (DC21, DC22)** Usukela enhlanganweni yawo nomgwaqo Omkhulu u-728, uqhubeke ubheke eningizimu-mpumalanga, phezu kwe-Umlazi Location No. 4676, uwele umfula uMkomazi, ungene eMbhele No. 16581, uphele enhlanganweni yawo nomgwaqo Omkhulu u-739.

## On-Line Main Road 752: Main Road 6-4 - Main Road 16-3 (DC24 & DC28)

From its junction with Main Road 6-4 near Cwaka, proceeding in a general north-easterly direction over the Klip River Location No. 4665, passing the Bhekabantu School, passing through Vimbukhalo, passing the Zombane, Holwane and Pano Schools, passing through Nocomboshe, passing the Mbusweni School, crossing the Buffalo River, over Reserve No. 18 No. 15838, crossing the Bedlana River, over Reserve No. 19 No. 15839, passing the Qhobo and Gwija Schools, crossing the Bedlana River again, re-entering Reserve No. 18 No. 15838, passing the Kufanelesibonge and Ntabasibahle Schools, again over Reserve No. 19 No. 15839, crossing the Gubazi and Mpunzini Rivers, over Lot 11 Qudeni No. 9310, passing the Gubazi School, entering Corridale No. 11630, terminating at its junction with Main Road 16-3 near Madhlozi.

# Umgwaqo Omkhulu ohlongozwayo u-752: Umgwaqo Omkhulu u-6-4 – Umgwaqo Omkhulu u-16-3 (DC 24 & DC 28)

Usukela enhlanganweni yawo nomgwaqo omkhulu u-6-4 eduze nase Cwaka, uqhubeke ubheke enyakathompumalanga phezu kwase Klip River Location No. 4665, udlule izikole iZombane, Holwane kanye ne Pano, unqamule kwa Nocomboshe, udlule isikole iMbusweni, uwele umfula iBaffalo, phezu kuka Reserve No. 18 No. 15838, uwele umfula uBedlana, phezu kuka Reserve No. 19 No. 15839, udlule izikole iQhobo kanye ne Gwija, uphinde uwele umfula uBedlana, uphinde ungene kuReserve No. 18 No. 15838, udlule izikole iFanelesibonge kanye neNtabasibahle phezu kuka Reserve No. 19 No. 15839, uwele imifula iGubazi kanye neMpunzini, phezu kuka Lot 11 Qudeni No. 9310, udlule isikole iGubazi, ungene ku Corridale No. 11630, uphele enhlanganweni yawo nomgwaqo omkhulu u-16-3 eduze nase Madhlozi.

#### On-Line Main Road 753: Main Road 6 Section 4 – Main Road 280 DC24)

From its junction with Main Road 6-4 at Tugela Ferry, proceeding in the general westerly direction over the Klip River Location No. 4665, passing through Tugela Ferry and the Sampofu area, passing the Mkhuphulangwenya School, crossing the Sampofu River, entering Mthembu No. 17484, changing to a south-westerly direction, crossing the Tugela River, terminating at Main Road 280 in the eMbabane area.

# Umgwaqo Omkhulu ohlongozwayo u-753: Umgwaqo Omkhulu u-6 isigaba 4 – Umgwaqo Omkhulu u-280 (DC24)

Usukela enhlanganweni yawo nomgwaqo omkhulu u-6 isigaba sesi-4 eTugela Ferry, uqhubeke ubheke ngase ntshonalanga phezu kwase Klip River Location No. 4665, udlule eTugela Ferry kanye nase Sampofu, udlule isikole iMkhuphulangwenya, uwele umfula iSampofu, ungene ku Mthembu No. 17484, ujike ubheke

eningizimu-ntshonalanga, uwele umfula uTugela, uphele enhlanganweni yawo nomgwaqo omkhulu u-280 eMbabane.

### **SCHEDULE / UHLELO E**

## District Road 75: Main Road 154 - Camel Hoek (DC22)

From its junction with Main Road 154 near Davos, proceeding in a general north-westerly direction over Doorn Kop No. 983 and Davos No. 16767, crossing a railway line, again over Doornkop No. 983, crossing Main Road 155, passing Doornkop, terminating at the common boundary of Doorn Kop No. 983 and Camel Hoek No. 1320.

### Umgwaqo Wesifunda u-75: Umgwaqo Omkhulu u-154 - Camel Hoek (DC22)

Usukela enhlanganweni yawo nomgwaqo omkhulu u-154 eduze nase Davos, uqhubeke ubheke enyakathontshonalanga phezu kwase Doorn Kop No. 983 kanye nase Davos No. 16767, uwele ujantshi wesitimela, uphinde phezu kwase Doornkop No. 983, uwele Umgwaqo omkhulu u-155, udlule eDoornkop, uphele kumngcele ohlukanise iDoorn Kop No. 983 kanye neCamel Hoek No. 1320.

## District Road 80: Main Road 12 Section 1 – Winterhoek (DC24)

From its junction with Main Road 12-1, proceeding in a general north-easterly direction over Mount Ernestina No. 1802 and Landsberg No. 1037, changing to a general north-westerly direction, over Kranskloof No. 1038, passing the Macongco School, passing Winterhoek, passing Thornview, terminating on the north-western boundary of Winterhoek No. 1108.

### Umgwaqo Wesifunda u-80: Umgwaqo Omkhulu u-12 Isigaba 1 – Winterhoek (DC24)

Usukela enhlanganweni yawo nomgwaqo omkhulu u-12-1, uqhubeke ubheke enyakatho-mpumalanga phezu kwase Mount Ernestina No. 1802 kanye nase Lansberg No. 1037, ujike ubheke enyakatho-ntshonalanga, phez kwase Kranskloof No. 1038, udlule isikole iMacongo, udlule eWinterhoek, udlule eThornview, uphele kumngcele ongase nyakatho-ntshonalanga yase Winterhoek No. 1108.

#### District Road 280: Main Road 38 – District Road 114 (DC25)

From its junction with Main Road 38, proceeding in a general south-easterly direction along the common boundary of Cronje's Flat No. 7506, Try Again No. 8674, and Gerts Kloof No. 8535, changing to a general north-easterly direction along the common boundary of Gedult No. 17854 and Groenehoek No. 16784, over Gedult No. 17854, along the common boundary of Gedult No. 17854 and Verdriet No. 8828, over Verdriet No. 8828, passing through the Geduld community, passing the Lethukuthula, Verdriet and Phathakahle Schools, changing to a general south-easterly direction, over Weltevreden No. 3625 and Klip Rand No. 3723, along the common boundary of Klip Rand No. 3723 and Klip Rots No. 10958, over Kakaninis Kraal No. 3724 and Maria No. 3740, terminating at its junction with District Road 114 very near the common boundary of Maria No. 3740 and Bulwer No. 4250.

## Umgwaqo wesifunda u-280: Umgwaqo omkhulu u-38 - Umgwaqo wesifunda u-114 (DC25)

Usukela enhlanganweni yawo nomgwaqo omkhulu u-38, uqhubeke ubheke eningizimu-mpumalanga, phezu komngcele ophakathi kwe-Cronje's Flat No. 7506, Try Again No. 8674 and Gerts Kloof No. 8535, ujike ubheke enyakatho-mpumalanga phezu komngcele ophakathi kweGedult No. 17854 neVerdriet No. 8828, phezu kweVerdriet No. 8828, unqamule eGeduld, udlule izikole iLethukuthula, Verdriet nePhathakahle, ujike ubheke eningizimu-mpumalanga, phezu kweWeltevreden No. 3625 ne Klip Rand No. 3723, phezu komngcele ophakathi kweKlip Rand No. 3723 ne Klip Rots No. 10958, phezu Kakaninis Kraal No. 3724 neMaria No. 3740, uphele enhlanganweni yawo nomgwaqo wesifunda u-114 eduze nomngcele ophakathi kweMaria No. 3740 neBulwer No. 4250.

#### District Road 361: Main Road 27-3 – Silverdale (DC 22)

From its junction with Main Road 27-3, proceeding in a general north-westerly direction over Sussex Farm No. 11178 and Avon No. 10487, passing the Isiphethu Semfundo School, again over Sussex Farm No. 11178, Rock Farm B No. 11124 and The Bend No. 17199, terminating at the boundary of Silverdale No. 12181.

#### Umgwaqo Wesifunda u-361: Umgwaqo Omkhulu u-27-3 – Silverdale (DC22)

Usukela enhlanganweni yawo nomgwaqo omkhulu u-27-3, uqhubeke ubheke enyakatho-ntshonalanga phezu kwase Sussex Farm No. 11178, Avon No. 10487, udlule isikole Isiphethu Semfundo, uphinde ungene ku

Sussex Farm No. 11178, Rock Farm B No. 11124, The Bend No. 17199, uphele kumngcele wase Silverdale No. 12181.

### District Road 385: Main Road 173 Section 2 - Local Road 311 (DC23)

From its junction with Main Road 173-2, proceeding in a general north-easterly direction over Malan Spruit No. 1122, crossing the Rensburgspruit River, over Vaal Krans No. 1230, entering Rong Poort No. 1337, passing the Trig. Beacon No. 105, entering Braak Fontein No. 1121, passing the Trig. Beacon No. 104 at iNdundulu, entering Rong Poort Spruit No. 1200, changing to a general easterly direction, crossing the aMawelawela and uMngwenya Rivers, entering Zypher Fontein No. 1212, passing the Emngwenya School, changing to a general north-easterly then northerly direction, terminating at its junction with Local Road 311 near the northern boundary of Zypher Fontein No. 1212.

# Umgwaqo Wesifunda u-385: Umgwaqo Omkhulu u-173 Isigaba 2 – Umgwaqo Wangaphakathi u-311 (DC23)

Usukela enhlanganweni yawo noMgwaqo Omkhulu u-173-2, uqhubeke ubheke enyakatho-ntshonalanga phezu kweMalan Spruit No. 1122, uwele umfula iRensburgspruit, phezu kwe Vaal Krans No. 1230, ungene eRong Poort No. 1337, udlule isikhonkwane No. 105, ungene eBraak Fontein No. 1121, udlule isikhonkwane No. 104 eNdundulu, ungene eRong Poort Spruit No. 1200, ujike ubheke empumalanga, uwele imifula eMawelawela noMgwenya, ungene e Zypher Fontein No. 1212, udlule isikole i-Emngwenya, ujike ubheke enyakatho-mpumalanga bese ubheke enyakatho, uphele enhlanganweni yawo noMgwaqo Wangaphakathi u-311 eduze nomngcele osenyakatho we Zypher Fontein No. 1212.

#### District Road 423: Main Road 211 – District Road 98 (DC25)

From its junction with Main Road 211, proceeding in a general north-easterly direction over Gordon No. 9481, entering Brack Hoek No. 2271, passing the Mahlekehlathini School and Brakhoek, over Pomeroy No. 4294 and Niekerk's Stroom No. 15790, entering Imbizana No. 4292 and then running along the common boundary of Imbizana No. 4292 and Schaap Vlakte No. 2988, terminating at its junction with District Road 98 on Schaap Vlakte No. 2988.

## Umgwaqo wesifunda u-423: Umgwaqo omkhulu u-211 – Umgwaqo wesifunda u-98 (DC 25)

Usukela enhlanganweni yawo nomgwaqo omkhulu u-211, uqhubeke ubheke enyakatho-mpumalanga phezu kweGordon No. 9481, ungene eBrack Hoek No. 2271, udlule isikole iMahlekehlathini neBrakhoek, phezu kwePomeroy No. 4294 ne Niekerk's Stroom No. 15790, ungene e-Imbizana No. 4292 bese uhambe phezu komngcele ophakathi kwe Imbizana No. 4292 ne Schaap Vlakte No. 2988, uphele enhlanganweni yawo nomgwaqo wesifunda u-98 eSchaap Vlakte No. 2988.

#### District Road 425: Main Road 190 - Craigmillar School (DC24)

From its junction with Main Road 190, proceeding in a general north-westerly direction over Dori No. 5351, entering Rama No. 3231, changing to a westerly direction, entering Craigmillar No. 2971, changing to a general south-westerly direction, running parallel to the Sibindi River, terminating at the Craigmillar School.

### Umgwaqo Wesifunda u-425: Umgwaqo Omkhulu u-190 – Isikole iCraigmillar (DC 24)

Usuka enhlanganweni yawo nomgwaqo omkhulu u-190, uqhubeke ubheke enyakatho-ntshonalanga phezu kuka Dori No. 5351, ungene ku Rama No. 3231, ujike ubheke entshonalanga, ungene ku Craigmillar No. 2971, ujike ubheke eningizimu-ntshonalanga, uhambe ngokulingana nomfula uSibindi, uphele esikoleni iCraigmillar.

#### District Road 536: Main Road 46 Section 1 - Langkrans (DC26)

From its junction with Main Road 46-1 near Nyembe, proceeding in a general south-easterly direction, over Nyembe No. 184, running alongside the railway line, entering Beta No. 844, passing the old Alpha anthracite mine, passing Rusplaas, over Rustplaats No. 165, Bloemhof No. 127 and Langkrans No. 833, terminating at the south-eastern boundary of Langkrans No. 833.

## Umgwaqo Wesifunda u-536: Umgwaqo Omkhulu 46 Isigaba 1 – Langkrans (DC26)

Usukela enhlanganweni yawo noMgwaqo Omkhulu u-46-1 eduze nakwaNyembe, uqhubeke ubheke e ningizimu-mpumalanga phezu kweNyembe No. 184, uhambisane nojantshi wesitimela, ungene eBeta No. 844, udlule imayini endala i-Alpha anthracite, udlule eRusplaas, phezu kweRustplaas No. 165, Bloemhof No. 127 neLangkrans No. 833, uphele kumngcele oseningizimu-mpumalanga weLangkrans No. 833.

### District Road 569: Main Road 41 – Brakspruit (DC25)

From its junction with Main Road 41 near Baltespruit, proceeding in a general south-westerly direction over Vlakplaats No. 83, crossing the Spartelspruit, passing Vlakplaats, entering Brakspruit No. 52, changing to a southerly direction, passing Brakspruit, terminating at the boundary of Portion 8 of Brakspruit No. 52.

#### Umgwaqo wesifunda u-569: Umgwaqo omkhulu u-41 – Brakspruit (DC25)

Usukela enhlanganweni yawo nomgwaqo omkhulu u-41 eduze kwaseBaltespruit, uqhubeke ubheke eningizimu-ntshonalanga phezu kweVlakplaats No. 83, uwele umfula iSpartelspruit, udlule eVlakplaats, ungene eBrakspruit No. 52, ujike ubheke eningizimu, udlule Brakspruit, uphele kumngcele wePortion 8 of Brakspruit No. 52.

## District Road 604: National Road 2 Section 21 – Local Road 301 (DC43)

From its junction with National Road 2-21 at Willowdale, proceeding in a general south-easterly direction over Stryd Fontein No. 255, entering Melk Spruit No. 293, passing Waterloo, terminating at its junction with Local Road 301 at the common boundary of Portion 1 and Portion 2 both of Melk Spruit No. 293.

# Umgwaqo Wesifunda u-604: Umgwaqo Weswelonke u-2 Isigaba 21 – Umgwaqo Wangaphakathi u-301 (DC43)

Usukela enhlanganweni yawo nomgwaqo wazwelonke u-2-21 eWillowdale, uqhubeke ubheke eningizimumpumalanga phezu kwase, Stryd fontein No. 255, ungene ku-Melk Spruit No. 293, udlule eWaterloo uphele enhlanganweni yawo nomgwaqo wangaphakathi u-301 kumngcele ophakathi kwaPortion 1 and Portion 2 be Melk Spruit No. 293.

## District Road 692: Main Road 335 – District Road 1279 (DC23)

From its junction with Main Road 335 on the eastern boundary of the Ezakheni A township, proceeding in a general south-easterly direction, over Ezakheni No. 16863 and Doornkloof No. 1184, passing the Bhekintuthuko School, re-entering Ezakheni No. 16863, changing to a general north-easterly direction at the Engcongwane School, crossing the Hattinghspruit, re-entering Doornkloof No. 1184, changing to a general northerly direction, over Roosdal No. 2171, re-entering Doornkloof No. 1184, over Vlak Plaats No. 1047, changing to a north-easterly direction, entering Doorn Kraal No. 1137, terminating at its junction with District Road 1279.

## Umgwaqo wesifunda u-692: Umgwaqoomkhulu u-335 - Umgwaqo wesifunda u-1279 (DC23)

Usukela enhlanganweni yawo nomgwaqo omkhulu u-335 emngceleni osempumalanga nelokishi lase-Ezakheni A, uqhubeke ubheke eningizimu-mpumalanga, phezu kwe-Ezakheni No. 16863 neDoornkloof No. 1184, udlule isikole iBhekintuthuko, uphide ungene e-Ezakheni No. 16863, ujike ubheke enyakathompumalanga esikoleni i-Engcongwane, uwele umfula iHattinghspruit, uphinde ungene eDoornkloof No. 1184, ujike ubheke enyakatho, phezu kweRoosdal No. 2171, uphinde ungene eDoornkloof No. 1184, phezu kweVlak Plaats No. 1047, ujike ubheke enyakatho-mpumalanga, ungene eDoorn Kraal No. 1137, uphele enhlanganweni yawo nomgwaqo wesifunda u-1279.

#### District Road 1202: Main Road 8 Section 3 – Main Road 602 (DC 43)

From its junction with Main Road 8-3 at Moyeni, proceeding in a general north-westerly direction over Upper Umkomaas Location No. 3 No. 16417, passing the Loretto area, changing to a southerly direction within Natali, crossing the Ngwangwane River, entering Riverside No. 18127, terminating on its junction with Main Road 602.

## Umgwaqo wesifunda u-1202: Umgwaqo omkhulu u-8 Isigaba 3 - Umgwaqo omkhulu 602 (DC 43)

Usukela enhlanganweni yawo nomgwaqo omkhulu u-8-3 eMoyeni, uqhubeke ubheke enyakathontshonalanga phezu kwe-Upper Umkomaas Location No.3 No. 16417, udlule endaweni yaseLoretto, ujike ubheke eningizimu endaweni yaseNatali, uwele umfula iNgwangwane, ungene Riverside No. 18127, uphele ehlanganweni yawo nomgwao omkhulu u-602.

## District Road 1220: Main Road 7 Section 3 – Local Road 2083 (DC43)

From its junction with Main Road 7-3, proceeding in a general north-westerly direction over Upper Umkamaas Location No. 2 No. 16615, passing the Ntabamakhaba School, changing to a general northeasterly then back to a general north-westerly direction, crossing the Nkelabantwana River, passing through the Umlazi and Emvuleni areas, passing the Emangwaneni School, changing to a general westerly direction, passing through Ndonyela, terminating at its junction with Local Road 2083 and Local Road 2120 near the eastern boundary of Glencolville No. 5382

# Umgwaqo wesifunda u-1220: Umgwaqo omkhulu u-7 Isigaba 3 – Umgwaqo wangaphakathi u 2083 (DC43)

Usukela enhlanganweni yawo nomgwaqo omkhulu u 7-3, uqhubeke ubheke enyakatho-ntshonalanga phezu kwe Upper Umkamaas Location No. 2 No. 16615, udlule isikole iNtabamakhaba, ujike ubheke enyakathompumalanga bese uphinde ubheke enyakatho-ntshonalanga, uwele umfula iNkelabantwana, unqamule ezindaweni Umlazi nase-Emvuleni, udlule isikole i-Emangwaneni, ujike ubheke entshonalanga, unqamule eNdonyela, uphele enhlanganweni yawo nomgwaqo wangaphakathi u-2083 nomgwaqo wangaphakathi u-2120 eduze nomngcele osempumalanga weGlencoe No. 5382.

## District Road 1237: Main Road 331 – District Road 1253 (DC23)

From its junction with Main Road 331 near the Injesuthi School, proceeding in a general south-westerly direction, over the Drakensberg Location No. 2 No. 9605, crossing the Little Tugela River, changing to a general north-easterly direction, passing through the Silimangamehlo area, passing the Emadolobheni and Hlabane Schools, terminating at its junction with District Road 1253 near Emandabeni and east of the Mountainview School.

#### Umgwaqo wesifunda u-1237: Umgwaqo omkhulu u-331 – Umgwaqo wesifunda u-1253 (DC23)

Usukela enhlanganweni yawo nomgwaqo omkhulu u-331 eduze nesikole Injesuthi, uqhubeke ubheke eningizimu-ntshonalanga, phezu kwe Drakensberg Location No. 2 No. 9605, uwele umfula iLittle Tugela, ujike ubheke enyakatho-mpumalanga, unqamule endaweni yaseSilimangamehlo, udlule izikole i-Emadolobheni neHlabane, uphele enhlanganweni yawo nomgwaqo wesifunda u-1253 eduze kwase-Emandabeni nase mpumalanga yesikole iMountainview.

#### District Road 1246: Edashi - KwaSobabili (DC23)

From its intersection with Main Road 29 and District Road 2473 at the northern boundary of Edashi, proceeding in a general north-easterly direction, over the Drakensberg Location No. 1 No. 9604, passing the Edilini School, crossing the Little Bushmans River, passing the Siqalokusha School, crossing the Little Bushmans River again, terminating at its junction with District Road 1241 within KwaSobabili.

## Umgwaqo wesifunda u-1246: Edashi – KwaSobabili (DC23)

Usukula enhlanganweni yawo nomgwaqo omkhulu u-29 nomgwaqo wesifunda u-2473 emngceleni osenyakatho wase-Edashi, uqhubeke ubheke enyakatho-mpumalanga, phezu kweDrakensberg Location No. 1 No. 9604, udlule isikole i-Edilini, uwele umfula iLittle Bushmans, udlule isikole iSiqalokusha, uphinde uwele umfula iLittle Bushmans, uphele enhlanganweni yawo nomgwaqo wesifunda u-1241 eKwaSobabili.

## District Road 1255: Main Road 394 - Nooitgedacht (DC23)

From its junction with Main Road 394 near the Diepsloot River, proceeding on a general southerly direction over Emmaus Mission Reserve No. 6864, running alongside the Diepsloot River, entering the Upper Tugela Location No. 4665, changing to a general south-westerly direction, passing through the Empimbe area, continuing alongside the Zinyonyana hill, crossing the Ophondweni River, changing to a southerly direction, terminating at the common boundary of the Upper Tugela Location No. 4665 and Nooitgedacht No. 2154.

## Umgwaqo Wesifunda u-1255: Umgwaqo Omkhulu u-394 – Nooitgedacht (DC23)

Usukela enhlanganweni yawo noMgwaqo Omkhulu u-394 eduze nomfula uDiepsloot, uqhubeke ubheke eningizimu phezu kwe-Emmaus Mission Reserve No. 6864, uhambe ngokuqondana nomfula iDiepsloot, ungene e-Upper Tugela Location No. 4665, ujike ubheke eningizimu-ntshonalanga , udlule indawo yase e-Empimbe, ugudle igquma iZinyonyana, uwele umfula i-Ophondweni, ujike ubheke eningizimu, uphele kumngcele ophakathi kwe Upper Tugela Location No. 4665 ne Nooitgedacht No. 2154.

## District Road 1264: Main Road 304 - Busingatha No. 3 (DC23)

From its junction with Main Road 304 near the Bangani School, proceeding in a general southerly direction over the Upper Tugela Location No. 4794, running parallel to the Busingatha River, passing through Busingatha No. 1, passing the Busingatha Clinic and the Ebusingatha School, passing through Busingatha No. 2, crossing the Busingatha River, changing to a south-westerly direction, terminating at the southern end of Busingatha No. 3.

## Umgwaqo Wesifunda u-1264: Umgwaqo Omkhulu u-304 – Busingatha No. 3 (DC23)

Usukela enhlanganweni yawo nomgwaqo omkhulu u-304 eduze kwesikole iBangani, uqhubeke ubheke eningizimu phezu kwase-Upper Tugela Location No. 4794, uhambe ngokuqondana nomfula uBusingatha, udlule eBusingatha No. 1, umtholampilo iBusingatha kanye nesikole i-Ebusingatha, udlule eBusingatha No.

2, uwele umfula uBusingatha, ujike ubheke eningizimu-ntshonalanga, uphele eningizimu yokuphela kweBusingatha No. 3.

## District Road 1297: Main Road 291 – District Road 1301 (DC24)

From its junction with Main Road 291 near KwaNyezi, proceeding in a general north-easterly direction, over Reserve No. 18 No. 15838, passing the Nomdumo and Kwayezi Schools, the KwaNyezi Clinic and the Mabululwana School, changing to a general north-westerly direction, crossing the Ngwebini River then a tributary of the Ngwebini River, terminating at its intersection with District Road 1301 and Local Road 1970 near the Patsoana School.

## Umgwaqo omkhulu u-1297: Umgwaqo omkhulu u-291 – Umgwaqo wesifunda u-1301 (DC24)

Usukela enhlanganweni yawo nomgwaqo omkhulu u-291 eduze naKwaNkanyezi, uqhubeke ubheke enyakatho-mpumalanga, phezu kwe Reserve No. 18 No. 15838, udlule izikole iNomdumo neKwayezi, umtholampilo iKwaNyezi nesikole iMabululwana, ujike ubheke enyakatho-ntshonalanga, uwele umfula iNgwebini kanye nomfudlana ongenela Emfuleni iNgwebini, uphele enhlanganweni yawo nomgwaqo wesifunda u-1301 nomgwaqo wangaphakthi u-1970 eduze nesikole iPatsoana.

#### District Road 1321: Main Road 16 Section 4 - Welgemoed (DC24)

From its junction with Main Road 16-4 near Jakkalsdans, proceeding in a westerly direction over Jackalsdance No. 26 and Uitkyk No. 49, crossing the Vumankala River, changing to a north-westerly direction, entering Witkop No. 308, passing through the Nyakaza area and the Trig. Beacon No. 339, changing to a south-westerly direction, terminating at the common boundary of Witkop No. 308 and Welgemoed No. 520.

## Umgwaqo Wesifunda u-1321: Umgwaqo Omkhulu u-16 Isigaba 4 – Welgemoed )DC24)

Usukela enhlanganweni yawo noMgwaqo Omkhulu u-16-4 eduze kwaseJakkalsdans, uqhubeke ubheke entshonalanga phezu kweJackalsdance No. 26 ne Uitkyk No. 49, uwele umfula iVumankala, ujike ubheke e nyakatho-ntshonalanga, ungene eWitkop NO. 308, udlule indawo yaseNyakaza nesikhonkwane No. 339, ujike ubheke eningizimu-ntshonalanga, uphele kumngcele ophakathi kweWitkop No. 308 neWelgemoed No. 520.

## District Road 1331: Main Road 233 - Madadeni (DC25)

From its intersection with Main Road 233 and District Road 1335 near Massondale, proceeding in a general south-westerly direction over Massondale No. 9900, Kafir Draai No. 9051 and Riversmeet No. 14541, crossing the Mbizana River, over Madadeni No. 15961, terminating at the common boundary of Madadeni No. 15961 and the Madadeni Township.

#### Umgwaqo Wesifunda u-1331: Umgwaqo Omkhulu u-233 - Madadeni (DC25)

Usukela enhlanganweni yawo nomgwaqo omkhulu u-233 kanye nomgwaqo wesifunda u-1335 eduze nase Massondale, uqhubeke ubheke ngase eningizimu-ntshonalanga phezu kwase Mssondale No. 9900, Kafir Draai No. 9051 kanye nase Riversmeet No. 14541, uwele umfula iMbizana, phezu kweMadadeni No. 15961, uphele emngceleni ophakathi kweMadadeni No. 15961 nelokishi iMadadeni.

#### District Road 1333: Main Road 483 – Madadeni P (DC25)

From its junction with Main Road 483, proceeding in a general westerly direction over Buhle-Bomzinyathi A No. 17494, Lot NGR of Jackalspan No. 11942, Lot NGR of Leslie No. 11936, and Buhle-Bomzinyathi A No. 17494 again, passing the Sizanani and Sizamokuhle Schools, crossing the Teku River, entering the Madadeni P township on Stafford No. 8951, terminating at its junction with a road in Madadeni P.

### Umgwaqo wesifunda u-1333: Umgwaqo omkhulu u-483 - Madadeni P (DC25)

Usukela enhlanganweni yawo nomgwaqo omkhulu u-483, uqhubeke ubheke entshonalanga phezu koBuhle Bomzinyathi A No. 17494, Lot NGR of Jackalspan No. 11942, Lot NGR of Leslie No. 11936, uphinde ungene kuBuhle Bomzinyathi A No. 17494, udlule izikole iSizanani neSizamokuhle, uwele umfula iTeku, ungene elokushini laseMadadeni P eStafford No. 8951, uphele enhlanganweni yawo nomgwaqo oseMadadeni P.

## District Road 1335: Main Road 233 – Massondale (DC25)

From its junction with Main Road 233 at Job's Town, proceeding in a general south-westerly direction over Forvie No. 4520 and Suspense No. 4326, crossing the Teku River, over Massondale No. 9900, terminating at its junction with Main Road 233 and District Road 1331 at Massondale.

#### Umgwaqo Wesifunda u-1335: Umgwaqo Omkhulu u-233 – Massondale (DC25)

Usukela enhlanganweni yawo noMgwaqo Omkhulu u-233 eJob's Town, uqhubeke ubheke e ningizimuntshonalanga phezu kweForyie No. 4520 ne Suspense No. 4326, uwele umfula iTeku, phezu kweMassondale NO. 9900, uphele enhlanganweni yawo noMgwaqo Omkhulu u-233 noMgwaqo Wesifunda u-1331 eMassondale.

## District Road 1337: Main Road 38 - Main Road 296 (DC25)

From its junction with Main Road 38 near the Fairbreeze School, proceeding in an easterly direction over Buhle-Bumzinyathi B No. 17495, passing Fairbreeze, terminating at its junction with Main Road 296.

## Umgwaqo Wesifunda 1337: Umgwaqo Omkhulu u-38 - Umgwaqo Omkhulu u-296 (DC25)

Usukela enhlanganweni yawo noMgwaqo Omkhulu u-38 eduze nesikole iFairbreeze, uqhubeke ubheke empumalanga phezu koBuhle-Bumzinyathi B No. 17495, udlule e-Fairbreeze, uphele enhlanganweni yawo noMgwaqo Omkhulu u-296.

### District Road 1525: Mvoti River - Main Road 549 (north) (DC24)

From its junction with Main Road 549 (south) near the Mvoti River, proceeding in a general north-westerly direction, over the Umvoti Location No. 4667, passes Situndu, the Esiqhophweni School, the St. Joan of Arc Mission Station and the Trig. Beacon No. 106, terminating at its junction with Main Road 549 (north).

## Umgwaqo Wesifunda u-1525: Umfula uMvoti – Umgwaqo Omkhulu u-549 (nyakatho) (DC24)

Usukela enhlanganweni yawo nomgwaqo omkhulu u-549 (nyakatho) eduze komfula uMvoti, uqhubeke ubheke enyakatho-nsthonalanga, phezu kwase-Umvoti Location No. 4667, udlule eSitundu, isikole i-Esiqhoqhweni, St. Joan of Arc Mission Station kanye nesikhonkwane No. 106, uphele enhlanganweni yawo nomgwaqo omkhulu u-549 (nyakatho).

## District Road 1530: Main Road 711 – District Road 1531 (DC29)

From its junction with Main Road 711, proceeding in a general south-easterly direction over Lot E No. 4687, crossing the Ndlovini River, entering the Umvoti Location No. 4667, passing through the Nhlangakazi area, changing to a general north-easterly then general south-easterly direction, passing the Dludla School and the Nsingane area, entering Langespruit No. 1180, terminating at its junction with District Road 1531 at Enhlanomfula.

## Umgwaqo Wesifunda u-1530: Umgwaqo Omkhulu u-711 – Umgwaqo Wesifunda u-1531 (DC29)

Usukela enhlanganweni yawo noMgwaqo Omkhulu u-711, uqhubeke ubheke eningizimu-mpumalanga, phezu kuka Lot E No. 4687, uwele umfula iNdlovini, ungene e-Umvoti Location No. 4667, unqamule eNhlangakazi, ujike ubheke enyakatho-mpumalanga bese ubheke eningizimu-mpumalanga, udlule iskole iDludla nendawo yaseNsingane, ungene eLangespruit No. 1180, uphele enhlanganweni yawo noMgwaqo Wesifunda u-1531 e-Enhlanomfula.

### District Road 1531: Main Road 20 Section 1 – Main Road 711 (DC29)

From its junction with Main 20-1 near Thrings Post, proceeding in a general south-westerly direction over Langespruit No. 1180, passing the Trig. Beacon No. 31, passing through the Enhlanomfula area, running parallel to the KwaMenshana River, entering the Umvoti Location No. 4667, passing the Trig. Beacon No. 163, passing the Imushane and Hlonono Schools and the Mtandeni Clinic, terminating at its junction with Main Road 711 within the Manzobeni area.

## Umgwaqo Omkhulu u-1531: Umgwaqo Omkhulu u-20 Isigaba 1 – Umgwaqo Omkhulu u-711 (DC29)

Usukela enhlanganweni yawo noMgwaqo Omkhulu u 20-1 eduze nase Thrings Post, uqhubeke ubheke e ningizimu-ntshonalanga phezu kweLangespruit No. 1180, udlule iskhonkwane No. 31, unqamule endaweni yase-Enhlanomfula, uhambe ngokuqondana nomfula iKwaMenshana, ungene e-Umvoti Location No. 4667, udlule isikhonkwane No. 163, udlule izikole Imushane ne Hlonono nomtholampilo iMthandeni, uphele enhlanganweni yawo noMgwaqo Omkhulu u-711 endaweni yaseManzobeni.

#### District Road 1583: Main Road 253 – Noekwane area (DC 28)

From its junction with Main Road 253, proceeding in a general northerly direction over Reserve No. 11 No. 15831 at the KwaMawanda area, passing the Mawanda and the Obuka Schools, crossing the Munywana River, changing to a south-westerly direction, terminating in the vicinity of the Noekwane area near the Nonlandzane River.

## Umgwaqo Wesifunda u-1583: Umgwaqo Omkhulu u-253 - KwaNoekwane (DC 28)

Usukela enhlanganweni yawo nomgwaqo omkhulu u-253, uqhubeke ubheke enyakatho phezu kuka Reserve No. 11 No. 15831 KwaMawanda, udlule izikole iMawanda kanye ne-Obuka, uwele Umfula iMunywana, ujike ubheke eningizimu-ntshonalanga, uphele eduze nakwaNoekwane eduze Nomfula uNonlandzane.

#### District Road 1640: District Road 1641 - Hotsprings (DC29)

From its junction with District Road 1641, proceeding in a north-easterly direction over Amangcolosi No. 17622, passing the turnoff to the Nophungwa School, terminating at the Hotsprings next to the Tugela River.

## Umgwaqo Wesifunda u-1640: Umgwaqo Wesifunda u-1641 - Hotsprings (DC29)

Usukela enhlanganweni yawo nomgwaqo wesifunda u-1641, uqhubeke ubheke enyakatho-mpumalanga phezu kwase Amangcolosi No. 17622, udlule umgwaqo ongena esikoleni iNophungwa, uphele e-Hotsprings eduze kamfula uTugela.

## District Road 1809: Main Road 450 - District Road 1813 (DC26)

From its junction with Main Road 450 near the Wela River and north of the Wela School, proceeding in a general northerly direction over the Reserve No. 12 No. 15832, crossing the Mbebe River, passing the Sizwelabantu School and passing through the Mbebe and Maqhomfini areas, terminating at its junction with District Road 1813.

## Umgwaqo Wesifunda u-1809: Umgwaqo Omkhulu u-450 – Umgwaqo Wesifunda u-1813 (DC26)

Usukela enhlanganweni yawo nomgwaqo omkhulu u-450 eduze komfula iWela kanye nenyakatho yesikole iWela, uqhubeke ubheke enyakatho phezu kwase-Reserve No. 12 No. 15832, uwele umfula iMbebe, udlule isikole iSizwelabantu kanye nezindawo zase Mbebe kanye nase Maqhomfini, uphele enhlanganweni yawo nomgwaqo wesifunda u-1813.

## District Road 1826: Main Road 234 – District Road 1812 (DC26)

From its junction with Main Road 234, proceeding in a general south-easterly direction over the Reserve No. 12 No. 15832, passing the Mandlakazi, Gwavumane and Nkombabantu Schools, changing to a general south-westerly direction, crossing the Ntweni River, terminating at its junction with District Road 1812 near the KwaMabulalambiza River.

## Umgwaqo Wesifunda u-1826: Umgwaqo Omkhulu u-234 – Umgwaqo Wesifunda u-1812 (DC26)

Usukela enhlanganweni yawo nomgwaqo omkhulu u-234, uqhubeke ubheke enyakatho-mpumalanga phezu kuka Reserve No. 12 No. 15832, udlule isikole Mandlakazi, Gwavumane and Nkombabantu , ujike ubheke eningizimu-entshonalanga, uwele umfula Ntweni, uye ekupheleni eduze Umgwaqo Wesifunda u-1812 eduze nomfula KwaMabulalambiza.

## District Road 1844: District Road 1867 - Mkhunjini School (DC26)

From its junction with District Road 1867, proceeding in a general south-easterly direction, over Simdlangentsha No. 16956, passing through Vusumuzi, over Belgrade No. 27, again over Simdlangentsha No. 16956, changing to a general southerly direction, passing through Mayandeni, passing the Manyandeni and Intongah Schools, changing to a general westerly then north-easterly direction, passing the Magwegwana School, terminating at the Mkhunjini School within KwaGabela.

## Umgwaqo Wesifunda u-1844: Umgwaqo Wefifunda u-1867 – Isikole iMkhunjini (DC26)

Usukela enhlanganweni yawo nomgwaqowesifunda u-1867, uqhubeke ubheke eningizimu-mpumalanga, phezu kwase Simdlangentsha No. 16956, udlule eVusumuzi, phezu kwase Belgrade No. 27, uphinde phezu kwase Simdlanentsha No. 16956, ujike ubheke eningizimu, udlule eMayandeni, udlule izikole Imanyandeni kanye ne Intonga, ujike ubheke ngasentshonalanga uphinde ubheke enyakatho-mpumalanga, udlule isikole iMagwegwana, uphele esikoleni iMkhunjini maphakathi naKwaGabela.

#### District Road 1930: National Road 2 Section 32 – Eureka (DC26)

From its junction with National 2-32, proceeding in a general southerly direction over Simdlangentsha No. 16956, crossing the Mnyame and Mvunyane Rivers, passing the Ntshiyangibone School, changing to a southeasterly direction, entering Pongola No. 61, terminating at its junction with District Road 1937 near Eureka.

## Umgwaqo Wesifunda u-1930: Umgwaqo KaZwelonke u-2 Isigaba 32 – Eureka (DC26)

Usukela enhlanganweni yawo nomgwaqo kazwelonke u-2-32, uqhubeke ubheke eningizimu phezu kwase Simdlangetsha No. 16956, uwele umfula uMnyame kanye neMvunyane, udlule isikole iNtshiyangibone, ujike ubheke eningizimu-mpumalanga, ungene e-Pongola No. 61, uphele enhlanganweni yawo nomgwaqo wesifunda u-1937 eduze kwase-Eureka.

#### District Road 2087: Main Road 123 – Main Road 299 (DC43)

From its junction with Main Road 123 at Igquma, proceeding in a general south-easterly direction over Upper Umkomaas Location No. 1 No. 16415, passing the Gqumeni clinic and the vicinity of the Gqumeni School, entering FP 232 No. 9499, terminating at its junction with Main Road 299.

## Umgwaqo Wesifunda u-2087: Umgwaqo Omkhulu u-123 - Umgwaqo Omkhulu u-299 (DC43)

Usukela enhlanganweni yawo nomgwaqo omkhulu u-123 e-Igquma, uqhubeke ubheke eningizimumpumalanga phezu kwase Upper Umkomaas No. 1 No. 16415, udlule umtholampilo iGqumeni nakude buduze nesikole iGqumeni, ungene eFP 232 No. 9499, uphele enhlanganweni yawo nomgwaqo omkhulu u-299

## District Road 2283: Main Road 28 Section 1 – Bhekuzulu (DC23)

From its junction with Main Road 28-1, south of the Tatazela School and the Madiba Clinic, proceeding in a south-westerly direction over Lot 7 Empangwene No. 5255 and Draycott A No. 5191, passing the Bhekuzulu School, going through the Bhekuzulu area, changing to a north-westerly direction, terminating within Bhekuzulu.

## Umgwaqo Wesifunda u-2283: Umgwaqo Omkhulu u-28 Isigaba 1 – Bhekuzulu (DC23)

Usukela enhlanganweni yawo noMgwaqo Omkhulu u-28-1 eningizimu yesikole iTatazela nomtholampilo iMadiba, uqhubeke ubheke eningizimu-ntshonalanga phezu kweLot 7 Empangwene No. 5255 ne Draycott A No. 5191, idlule isikole iBhekuzulu, unqamule endaweni yaseBhekuzulu, ujike ubheke enyakathontshonalanga, uphele eBhekuzulu.

## District Road 2323: Main Road 393 –Mfule River (DC 28)

From its junction with Main Road 393, proceeding in a general northerly direction, over uMfuli No. 16250, crossing the Nsimbakazi River, changing to a general north-westerly direction along the common boundary between Umfuli No. 16250 and Lot 257 Empangeni No. 13127, entering Reserve No. 11 No. 15831, running parallel to the Mfule River, passing the Thandinkosi School, terminating near the Mfule River.

### Umgwaqo Wesifunda u-2323: Umgwaqo Omkhulu u-393 - Umfula iMfule (DC28)

Usukela enhlanganweni yawo nomgwaqo Omkhulu u -393, uqhubeke ubheke enyakatho phezu kwase Mfuli No. 16250, uwele umfula iNsimbakazi , ujike ubheke enyakatho-ntshonalanga ugudle umngcele ophakathi kwase Mfule No. 16250 kanye nase Lot 257 Empangeni No. 13127, ungene kuReserve No. 11 No. 15831, uhambe ngokulingana nomfula iMfule, udlule isikole iThandinkosi, uphele eduze nomfula iMfule.

### District Road 2328: Main Road 235-1 - Main Road 484 (DC 28)

From its junction with Main Road 235-1 near the Nkodibe School, proceeding in a general south-westerly direction over Reserve No. 3 No. 15822, Lot 58 Umfolozi No. 15939 and back over Reserve No. 3 No. 15822, terminating at its junction with Main Road 484.

#### Umgwaqo Wesifunda u-2328: Umgwaqo Omkhulu u-235-1 – Umgwaqo Omkhulu u-484 (DC28)

Usukela enhlanganweni yawo nomgwaqo omkhulu u-235-1 eduze nesikole iNkodibe, uqhubeke ubheke eningizimu-ntshonalanga phezu kuka Reserve No. 3 No. 15822, ungene ku Lot 58 Umfolozi No. 15939 uphinde ungene ku Reserve No. 3 No. 15822, uphele enhlanganweni yawo nomgwaqo Omkhulu u -484.

## District Road 2329: Main Road 235-1 – Main Road 484 (DC 27)

From its junction with Main Road 235-1 just west of the Welani and Phola Schools, proceeding in a general southerly direction over Reserve No. 3 No. 15822, passing the Ebaswazini School, crossing the Nsane River, terminating at its junction with Main Road 484 near the Uphaphazi and Siyathuthuka Schools.

## Umgwaqo Wesifunda u-2329: Umgwaqo Omkhulu u-235-1 – Umgwaqo Omkhulu u-484 (DC27)

Usukela enhlanganweni yawo nomgwaqo omkhulu u-235-1 ngasentshonalanga yezikole iWelani kanye nePhola, uqhubeke ubheke eningizimu phezu kuka Reserve No. 3 No. 15822, udlule isikole Ebaswazini, uwele umfula iNsane, uphele enhlanganweni yawo nomgwaqo omkhulu u-484 eduze nezikole Uphaphazi kanye neSiyathuthuka.

### District Road 2353: Main Road 10 Section 2 – Nconcosi River (DC23)

From its junction with Main Road 10-2, proceeding in a general south-westerly direction over Boschmans Klip No. 1187, Beaulieu No. 2 No. 5593 and Upper Tugela Location No. 4794, passing through the Mpotsheni area and passing the Ezwelethu School, terminating at its junction with Local Road 460 at the Nconcosi River.

## Umgwaqo Wesifunda u-2353: Nomgwaqo Omkhulu u-10 Isigaba 2 – Umfula Nconcosi (DC23)

Usukela enhlanganweni yawo nomgwaqo omkhulu u-10-2, uqhubeke ubheke eningizimu-ntshonalanga phezu kwase Boschmans Klip No. 1187, Beaulieu No. 2 No. 5593 kanye nase Upper Tugela Location No. 4794, udlule endaweni yaseMpotsheni nasesikole i-Ezwelethu, uphele enhlanganweni yawo nomgwaqo wangaphakathi u-460 emfuleni iNconcosi.

### District Road 2354: Main Road 340 - District Road 118 (DC23)

From its junction with Main Road 340 near Woodford, proceeding in a south-westerly then north-westerly direction over Lot 4 Zand Spruit No. 5026, passing the Trig. Beacon No. 255 and the Woodford and Ekwaluseni Schools changing to a north-easterly direction, terminating at its junction with District Road 118.

## Umgwaqo Wesifunda u-2354: Umgwaqo Omkhulu u-340 – Umgwaqo Wesifunda u-118 (DC23)

Usukela enhlanganweni yawo nomgwaqo omkhulu u-340 eduze nase Woodford, uqhubeke ubheke eningizimu-ntshonalanga bese ubheka enyakatho-ntshonalanga phezu kwase Lot 4 Zand Spruit No. 5026, udlule eTrig. Beacon No. 255 kanye nezikole i-Woodford kanye ne-Ekwaluseni, ujika ubheke enyakatho-mpumalanga, uphele enhlanganweni yawo nomgwaqo wesifunda u-118.

## District Road 2357: Main Road 38 - Main Road 272 (DC25)

From its junction with Main Road 38 near the Mana School, proceeding in a general south-easterly direction over Annie No. 8798, passing the Mana, Annieville and Caca Schools, changing to a northerly then south-easterly direction, continuing through Annieville, crossing the Poonaspruit River, entering Alleen No. 2 No. 4280, passing the Buhle Be-Allen School, changing to a north-easterly direction, entering Nellie No. 8853, terminating at its junction with Main Road 272 near the common boundary of Alleen No. 2 No. 4280 and Nellie No. 8853.

## Umgwaqo Wesifunda u-2357: Umgwaqo Omkhulu u-38 – Umgwaqo Omkhulu u-272 (DC25)

Usukela enhlanganweni yawo noMgwaqo Omkhulu u-38 eduze nesikole iMana, uqhubeke ubheke eningizimu-mpumalanga phezu kwe Annie No. 8798, udlule izikole iMana, iAnnieville neCaca, ujike ubheke enyakatho bese ubheke empumalanga, uqhubeke nokunqamula e-Annieville, uwele umfula iPoonaspruit, ungene e-Alleen No. 4280, udlule isikole iBuhle Be-Allen, ujike ubheke enyakatho-mpumalanga, ungene eNellie No. 8853, uphele enhlanganweni yawo noMgwaqo Omkhulu u-272 eduze nomngcele ophakathi kwe Alleen No. 4280 ne Nellie No. 8853.

## District Road 2358: Main Road 272 – District Road 1340 (DC25)

From its junction with Main Road 272, proceeding in a general easterly direction over Cloneen No. 7591, entering Drangan No. 8844, running parallel to the Nqabakutolwa River, terminating at its junction with District Road 1340 near the Mbabane River.

## Umgwaqo Wesifunda u-2358: Umgwaqo Omkhulu u-272 – Umgwaqo Wesifunda u-1340 (DC25)

Usukela enhlanganweni yawo nomgwaqo omkhulu u-272, uqhubeke ubheke empumalanga phezu kwe-Cloneen No.7591, uhambe ngokuqondana nomfula iNqabakutolwa,uphele enhlanganweni yawo nomgwaqo wesifunda u-1340 eduze komfula uMbabane.

## District Road 2367: Sinathingi – Ingqwangele School (DC22)

From its junction with District Road 1125 near Sinathingi, proceeding in a general north-westerly direction over Zwaartkop Location No. 4669, crossing the Mpentshane River, terminating at the entrance to the Ingqwagele School.

### Umgwaqo Wesifunda u-2367: Sinathingi – Isikole Ingqwangele (DC22)

Usukela enhlanganweni yawo nomgwaqo wesifunda u -1125 eduze nase Sinathingi, uqhubeke ubheke enyakatho-ntshonalanga phezu kwase Zwaartkop Location No. 4669, uwele umfula iMpentshane, uphele ekungeneni kwesikole Ingqwangele.

#### District Road 2371: Main Road 495 - Main Road 745 (DC 27)

From its junction with Main Road 495 near Ndombeni, proceeding in a general south-westerly direction over Reserve No. 3 No. 15822, passing the Endombeni School and the Trig Beacon No. 3, terminating at its junction with Main Road 745.

### Umgwaqo Wesifunda u-2371: Umgwaqo Omkhulu u-495 – Umgwaqo Omkhulu u-745 (DC27)

Usukela enhlanganweni yawo nomgwaqo Omkhulu u-495 eduze kwase Ndombeni, uqhubeke ubheke ningizimu-ntshonalanga phezu kwase Reserve No. 3 No.15822, udlule isikole Endombeni kanye nesikhonkwane No. 3, uphele enhlanganweni yawo nomgwaqo omkhulu u-745.

#### District Road 2389: Main Road 515 – District Road 1559 (DC 28)

From its junction with Main Road 515 near Velebandhla, proceeding in a general north-easterly direction over Reserve No. 4 No. 15823, changing to a general northerly direction, terminating at its junction with District Road 1559.

**Umgwaqo Wesifunda u-2389: Umgwaqo omkhulu u-515 – Umgwaqo Wesifunda u-1559 (DC28)** Usukela enhlanganweni yawo nomgwaqo omkhulu u-515eduze kwase Velebandhla, uqhubeke ubheke enyakatho-mpumalanga phezu kuka Reserve No. 4 No. 15823, ujike ubheke enyakatho, uphele enhlanganweni yawo nomgwaqo wesifunda u -1559.

#### District Road 2395: Main Road 712 – District Road 890 (DC 29)

From its junction with Main Road 712 near the Dabango River, proceeding in a general north-westerly direction over Umvoti Location No. 4667, terminating at its junction with District Road 890.

## Umgwaqo Wesifunda u-2395: Umqwaqo Omkhulu u-712 – Umgwaqo Wesifunda u-890 (DC 29)

Usukela enhlanganweni yawo nomgwaqo Omkhulu u-712 eduze komfula iDabango, uqhubeke ubheke enyakatho-ntshonalanga phezu kwase Umvoti Location No. 4667, uphele enhlanganweni yawo nomgwaqo wesifunda u-890.

#### District Road 2404: Main Road 33 Section 1 - Main Road 314 Section 1 (DC23)

From its junction with Main Road 33-1, proceeding in a general northerly direction, passing through the Wasbank township, crossing the Nkunzi River, passing through the Nkunzi area, running parallel to the Nkunzi River, entering Stein Coal Spruit No. 1171, crossing the Nkunzi River again, terminating at its junction with Main Road 314-1.

# Umgwaqo Wesifunda u-2404: Umgwaqo Omkhulu u-33 Isigaba 1- Umgwaqo Omkhulu u-314 Isigaba 1 (DC23)

Usukela enhlanganweni yawo noMgwaqo Omkhulu u-33-1, uqhubeke ubheke enyakatho, udlule endaweni yaseWasbank, uwele umfula iNkunzi, udlule endaweni yaseNkunzi, uhambe ngokuqondana nomfula iNkunzi, ungene eStein Coal Spruit No. 1171, uphide uwele umfula iNkunzi, uphele enhlanganweni yawo noMgwaqo Omkhulu u-314-1.

#### District Road 2438: Main Road 25-3 – District Road 1520 (DC 29)

From its junction with Main Road 25-3 near the Kruisfontein School, proceeding in a general south-westerly direction over Kruis Fontein No. 963 and Vaal Hoek No. 1231, crossing the Tongati River, over Umvoti Location No. 4667, passing the Ntathakusa School, terminating at its junction with District road 1520 south of the Trig. Beacon No. 196.

#### Umgwaqo Wesifunda u-2438: Umgwaqo Omkhulu u-25-3 – Umgwaqo Wesifunda u-1520 (DC29)

Usukela enhlanganweni yawo nomgwaqo omkhulu u-25-3 eduze nesikole iKruisfontein, uqhubeke ubheke eningizimu-ntshonalanga phezu kwase-Kruis Fontein No 963 kanye nase-Vaal Hoek No. 1231, uwele umfula iTongati, phezu kwase Umvoti Location No. 4667, udlule isikole iNtathakusa, uphele enhlanganweni yawo nomgwaqo wesifunda u-1520 eningizimu nesikhonkwane No. 196.

#### District Road 2439: District Road 118 – District Road 2101 (DC23)

From its junction with District Road 118 on the common boundary of Hartebeest Spruit No. 2174 and Crowfield No. 8854, proceeding in a general south-westerly direction over Crowfield No. 8854, going

through the Indanyama area, crossing the Tugela Vaal Main Canal, terminating at its junction with District Road 2101 near Rookdale No. 8855 and the Woodstock Dam.

## Umgwaqo Wesifunda u-2439: Umgwaqo Wesifunda u-118 - Umgwaqo Wesifunda u-2101 (DC23)

Usukela enhlanganweni noMgwaqo Wesifunda u-118 emngceleni ophakathi kweHartebeest Spruit No. 2174 neCrowfield No. 8854, uqhubeke ubheke e ningizimu-ntshonalanga phezu kweCrowford No. 8854, unqamule endaweni yaseNdandanya, uwele umzila omkhulu wamanzi iTugela Vaal, uphele enhlanganweni yawo noMgwaqo Wesifunda u-2101 eduze neRookdale No. 8855 nedamu iWoodstock.

## District Road 2443: Main Road 296 - Trig Beacon No. 94 (DC25)

From its junction with Main Road 296 (north), proceeding in a general south-easterly over Springbok Laagte No. 9666, Surrey No. 7936, Greenock No. 8818, passing the Greenock School and the Greenock Clinic, over Clifton No. 8936, passing Clifton, changing to a south-westerly direction over Newport No. 10006, Cupar No. 8324, passing the Cooper School, over Peach Hill No. 13672, terminating at its junction with Main Road 296 (south) near the Trig Beacon No. 94.

## Umgwaqo Wesifunda u-2443: Umgwaqo Omkhulu u-296 – Isikhonkwane No. 94 (DC25)

Usukela enhlanganweni yawo nomgwaqo omkhulu u-296 (nyakatho), uqhubeke ubheke eningizimumpumalanga phezu kwase Springbok Laagte No. 9666, Surrey No. 7936, Greenock No. 8818, udlule isikole i-Greenock kanye nomtholampilo i-Greenock, phezu kwase Clifton No. 8936, udlule e-Clifton, ujike ubheke eningizimu-ntshonalanga phezu kwase Newport No. 10006, Cupar No. 8324, udlule isikole i-Cooper, phezu kwase Peach Hill No. 13672, uphele enhlanganweni yawo nomgwaqo omkhulu u-296 (ningizimu) eduze kwesikhonkwane No. 94.

#### District Road 2449: Main Road 349 - Sundays River (DC23)

From its junction with Main Road 349, proceeding in a general easterly direction over Witte Klei Fontein No. 1341, passing the Wittekleifontein School, entering Zondagrivierspoort No. 1361, terminating at its junction with District Road 2304 near the Sundays River.

## Umgwaqo Wesifunda u-2449: Umgwaqo Omkhulu u-349 – Umfula u-Sundays (DC23)

Usukela enhlanganweni yawo nomgwaqo omkhulu u-349, uqhubeke ubheke empumalanga phezu kwase-Witte Klei Fontein No. 1341, udlule isikole i-Wittekleifontein, ungene eZondagrivierspoort No. 1361, uphele enhlanganweni yawo nomgwaqo wesifunda u-2304 eduze komfula u-Sundays.

#### District Road 2451: Main Road 29 - Main Road 379 (DC23)

From its junction with Main Road 29, proceeding in a general southerly direction over the Drakensberg Location No. 1 No. 9604, passing Edashi, changing to a general easterly direction, through Kwa-Bhekabezayo, terminating at its junction with Main Road 379.

#### Umgwaqo Wesifunda u-2451: Umgwaqo Omkhulu u-29 – Umgwaqo Omkhulu u-379 (DC23)

Usukela enhlanganweni yawo nomgwaqo omkhulu u-29, uqhube ubheke eningizimu phezu kwase-Drakensberg Location No.1 No. 9604, udlule Edashi, ujike ubheke empumalanga, udlule Kwa-Bhekabezayo, uphele enhlanganweni yawo nomgwaqo omkhulu u-379.

### District Road 2453: Main Road 363 – District Road 2288 (DC24)

From its junction with Main Road 363 near Pomeroy, proceeding in a general south-westerly direction, over the Klip River Location No. 4665, passing through the Msitha area, passing the Iphuphuma School, crossing the Mkhamo River, going around the Mpompolwane Mountain, terminating at its junction with District Road 2288 near Obanjeni.

### Umgwaqo Wesifunda u-2453: Umgwaqo Omkhulu u-363 – Umgwaqo Wesifunda u-2288 (DC24)

Usukela enhlanganweni yawo nomgwaqo omkhulu u-363 eduze kwasePomeroy, uqhubeke ubheke eningizimu-ntshonalanga phezu kwase-Klip River Location No. 4665, unqamule endaweni yaseMasitha udlule isikole Iphuphuma, uwele umfula uMkhamo, ugudle intaba iMpompolwane, uphele enhlanganweni yawonoMgwaqo Wesifunda u-2288 eduze naso-Obanjeni.

#### District Road 2456: Main Road 208 – Watersmeet (DC23)

From its junction with Main Road 208, proceeding in a general north-westerly direction over Rooival No. 1101, passing through Watersmeet, changing to a general south-westerly direction, passing the Ingula Shool, terminating at its junction with District Road 44 within Watersmeet.

#### Umgwaqo Wesifunda u-2456: Umgwaqo Omkhulu u-208 - Watersmeet (DC23)

Usukela enhlanganweni yawo nomgwaqo omkhulu u-208, uqhubeke ubheke enyakatho-nsthonalanga phezu kwase-Rooival No. 1101, udlule e-Watersmeet, ujike ubheke eningizimu-nsthonalanga, udlule isikole Ingula, uphele enhlanganweni yawo nomgwaqo wesifunda u-44 ngaphakathi kwase-Watersmeet.

#### District Road 2457: District Road 2456 - Kwaphayikeni School (DC23)

From its junction with District Road 2456 within Watersmeet, proceeding in a general north-westerly direction over Rooival No. 1101, passing the Watersmeet Clinic and the Watersmeet and Esifubeni Schools, terminating at the Kwaphayikeni School.

### Umgwaqo Wesifunda u-2457: Umgwaqo Wesifunda u-2456 - Isikole iKwaphayikeni (DC23)

Usukela enhlanganweni yawo nomgwaqo wesifunda u-2456 ngaphakathi kwe-Watersmeet, uqhubeke ubheke enyakatho-ntshonalanga phezu kwase-Rooiyal No. 1101, udlule umtholampilo i-Watersmeet kanye nesikole i-Esifubeni, uphele esikoleni iKwaphayikeni.

### District Road 2458: Main Road 100 – District Road 1601 (DC 29)

From its junction with Main Road 100, proceeding in a general north-westerly direction over Umsinduzi Mission Reserve No. 8321, passing through the Inhlabamkhosi area, terminating at its junction with District Road 1601.

## Umgwaqo Wesifunda u-2458: Umgwaqo Omkhulu u-100 – Umgwaqo Wesifunda u-1601 (DC29)

Usukela enhlanganweni yawo nomgwaqo omkhulu u-100, uqhubeke ubheke enyakatho-ntshonalanga phezu kwase Umsinduzi Mission Reserve No. 8321, udlule endaweni yase-Inhlabamkhosi, uphele enhlanganweni yawo nomgwaqo wesifunda u- 1601.

### District Road 2468: Main Road 463 – Ngunjini Mine (DC 26)

From its junction with Main Road 463, proceeding in a general south-westerly direction over Brakfontein No. 779 and Geluk No. 236, changing to a general north-westerly direction, running alongside the Ngunjini mountain, over Twijvelhoek No. 174, changing to a north-easterly direction, terminating at the Ngunjini mine.

## Umgwaqo Wesifunda u-2468: Umgwaqo Omkhulu u-463 – Imayini iNgunjini (DC26)

Usukela enhlanganweni yawo nomgwaqo omkhulu u-463, uqhubeke ubheke eningizimu-ntshonalanga phezu kwase-Brankfontein No. 779 kanye nase-Geluk No. 236, ujike ubheke enyakatho-ntshonalanga, ugudle intaba iNgunjini, phezu kwase-Twijvelhoek No. 174, ujike ubheke enyakatho-mpumalanga, uphele emayini yaseNgunjini.

## District Road 2470: Main Road 709 – Main Road 719 (DC 29)

From its junction with Main Road 709 near the Amatikulu Hospital proceeding in a general south-westerly direction over the Matikulu Leper Location No. 16632 and the Reserve No. 8 No. 15828, passing the Emhlubulweni School and Clinic, crossing over the National Road 2 section 28, terminating at its junction with Main Road 719.

## Umgwaqo Wesifunda u-2470: Umgwaqo Omkhulu u-709 – Umgwaqo Omkhulu u-719 (DC29)

Usukela enhlanganweni yawo nomgwaqo omkhulu u-709 eduze kwesibhedlela i-Amatikulu, uqhubeke ubheke eningizimu-ntshonalanga phezu kwase Matikulu Leper Location No. 16632 kanye nase-Reserve No. 8 No. 15828, udlule isikole nomtholampilo i-Emhlubulweni, uwele umgwaqo kazwelonke u-2-28, uphele enhlanganweni yawo nomgwaqo omkhulu u-719.

#### District Road 2472: Main Road 55 – Gamalakhe (DC21)

From its junction with Main Road 55, proceeding in a general southerly direction, over Alfred Location No. 5 No. 15845, passing through the Nsangwini area, passing the Mavundla School, crossing the Mhlanga River, changing to a general westerly direction, passing the Ohlangeni School and the turnoff to the Galeni and Ensimbini Schools, terminating at Gamalakhe township north-west of the Olwandle School and the Trig. Beacon No. 216.

## Umgwaqo Wesifunda u-2472: Umgwaqo Omkhulu u-55 – Gamalakhe (DC21)

Usukela enhlanganweni yawo noMgwaqo Omkhulu u-55, uqhubeke ubheke eningizimu, phezu kwase-Alfred Location No. 5 No. 15845, unqamule endaweni yakwaNsangwini, udlule isikole iMavundla, uwele umfula

uMhlanga, ujike ubheke entshonalanga, udlule isikole i-Ohlangeni kanye nomgenelo wezikole iGaleni kanye ne-Ensimbini, uphele edolobhaneni lase Gamalakhe enyakatho-ntshonalanga yesikole i-Olwandle kanye nesikhonkwane No. 216.

### District Road 2473: Main Road 29 (east) – Main Road 29 (west) (DC23)

From its intersection with Main Road 29 (east) and District Road 1246, proceeding in a general southerly direction over the Drakensberg Location No. 1 No. 9604, through Edashi, passing the Estcourt School, changing to a general north-westerly then northerly direction, passing the Bambe School, terminating at its junction with Main Road 29 (west) on the Drakensberg Location No. 1 No. 9604.

# Umgwaqo wesifunda u-2473: Umgwaqo Omkhulu u-29 (mpumalanga) – Umgwaqo Omkhulu u-29 (ntshonalanga) (DC23)

Usukala empambanweni yawo nomgwaqo omkhulu u-29 (mpumalanga) kanye nomgwaqo wesifunda u-1246, uqhubeke ubheke eningizimu phezu kwase-Drakensberg Location No. 1 No. 9604, udlule Edashi, udlule isikole i-Estcourt, ujike ubheke enyakatho-ntshonalanga bese ubheka enyakatho, udlule isikole i-Bambe, uphele enhlanganweni yawo nomgwaqo omkhulu u-29 (ntshonalanga) e-Drakensberg Location No. 1 No. 9604.

#### District Road 2476: District Road 1339 - District Road 1340 (DC25)

From its junction with District Road 1339 near the Tendeka River, proceeding in a general southerly direction over the farm No. 17495, passing Lekkerwater, Mieliebult, the Trig. Beacon No. 42, and Shepstone Lake, over Uitkyk South No. 8747, terminating at its junction with District Road 1340.

## Umgwaqo Wesifunda u-2476: Umgwaqo Wesifunda u-1339 – Umqwaqo Wesifunda u-1340 (DC25)

Usukela enhlanganweni yawo nomgwaqo wesifunda u-1339 eduze komfula iTendeka, uqhubeke ubheke eningizimu phezu kwepulazi No. 17495, udlule i-Lekkerwater, i-Mieliebult, isikhonkwane No. 42 kanye nechibi i-Shepstone, phezu kwase-Uitkyk South No. 8747, uphele enhlanganweni yawo nomgwaqo wesifunda u-1340.

#### District Road 2477: Main Road 1 Section 6 – Wilde Als Spruit (DC22)

From its junction with Main Road 1-6, proceeding in a north-easterly direction, over Wilde Als Spruit No. 1085, passing by the Greendoch Dam, terminating at the north-eastern boundary of Portion 98 of Wilde Als Spruit No. 1085.

## Umgwaqo Wesifunda u-2477: Umgwaqo Omkhulu u-1 Isigaba 6 – Wilde Als Spruit (DC22)

Usukela enhlanganweni yawo nomgwaqo omkhulu u-1-6, uqhubeke ubheke enyakatho-mpumalanga phezu kwe Wilde Als Spruit No. 1085, udlule idamu iGreendoch, uphele kumngcele osenyakatho-mpumalanga ne Portion 98 of Wilde Als Spruit No. 1085.

## District Road 2484: National Road 11 Section 3 - Springbok (DC25)

From its junction with National Road 11-3, proceeding in a north-westerly direction over Bismarck No. 8561 and Eeden Vlei No. 8504, passing Eedenvlei, entering Sterkfontein B No. 8501, terminating at the common boundary of Sterkfontein B No. 8501 and Springbok No. 8467 near Springbok.

### Umgwaqo wesifunda u-2484: Umgwaqo kazwelonke u-11 Isigaba 3 – Springbok (DC25)

Usukela enhlanganweni yawo nomgwaqo kazwelonke u-11-3, uqhubeke ubheke enyakatho-ntshonalanga phezu kweBismarck No. 8561 ne-Eeden Vlei No. 8504, udlule e-Eedenvlei, ungene eSterkfontein B. No. 8501, uphele emngceleni ophakathi kweSterkfontein B. No. 8501 neSpringbok No. 8467 eduze kwaseSpringbok.

#### District Road 2486: Main Road 463 – District Road 2486 (DC26)

From its junction with Main Road 463 within eMondlo, proceeding in a general north-westerly direction, over Twijvelhoek No. 174, running parallel to the Ogogo River, changing to a northerly then to a general southeasterly direction, terminating at its junction with itself.

## Umgwaqo Wesifunda u-2486: Umgwaqo Omkhulu u-463 – Umgwaqo Wesifunda u-2486 (DC26)

Usukela enhlanganweni yawo nomgwaqo omkhulu u-463 eMondlo, uqhhubeke ubheke ngase nyakathontshonalanga, phezu kwase Twijvelhoek No. 174, uhambe ngokulingana nomfula u-Ogogo, ujike ubheke enyakatho uphinde ubheke eningizimu-mpumalanga, uphele enhlanganweni yawo nawo.

### **SCHEDULE / UHLELO F**

### Local Road 105: Main Road 14-2 – Boundary of Balmoral No. 13347 (DC 22)

From its intersection with Main Road 14-2 and District Road 774, proceeding in a general south-westerly direction over Balmoral No. 13347, changing to a north-westerly direction, passing the Onverwag School, terminating at the western boundary of Balmoral No. 13347.

# Umgwaqo Wangaphakathi u-105: Umgwaqo Omkhulu u-14-2 – emngceleni ka-Balmoral No. 13347 (DC22)

Usukela enhlanganweni yawo nomgwaqo omkhulu u-14-2 kanye nomgwaqo wesifunda u-774, uqhubeke ubheke eningizimu-ntshonalanga phezu kwase Balmoral No. 13347, ujike ubheke enyakatho-ntshonalanga, udlule isikole iOnverwag, uphele ngase ntshonalanga emngceleni ka-Balmoral No. 13347.

## Local Road 150: Main Road 280 - Main Road 373 (DC23)

From its junction with Main Road 280 near the Tugela River, proceeding in a general south-easterly direction over Krantzkop No. 8143, Retreat No. 8142, and Spring No. 13210, crossing the iNcunjane River, entering Koorn Spruit No. 4355, changing to a general north-easterly direction, crossing the Sikhehlenga River, entering Impafana No. 4677, terminating at its junction with Main Road 373 near the common boundary of Koorn Spruit No. 4355 and Impafana No. 4677.

#### Umgwaqo Wangaphakathi u-150: Umgwaqo Omkhulu u-280 - Umgwaqo Omkhulu u-373 (DC23)

Usukela enhlanganweni yawo noMgwaqo Omkhulu u-280 eduze nomfula iTugela, ubheke eningizimumpumalanga phezu kwase Krantzkop No. 8143, Retreat No. 8142 nase Spring No. 13210, uwele umfula iNcunjane ungene eKoorn Spruit No. 4355, ujike ubheke enyakatho-mpumalanga, uwele umfula iSikhehlenga, ungene e-Impafana No. 4677, uphele enhlanganweni yawo noMgwaqo Omkhulu u-373 eduze nomngcele ophakathi kweKoorn Spruit ne-Impafana No. 4677.

#### Local Road 195: District Road 577 – Mowbray School (DC24)

From its junction with District Road 577, proceeding in a general south-easterly direction over Burleigh No. 1863, Canema No. 1881, Baviaans Krans No. 1981 and Mowbray no. 2088, terminating at the Mowbray School.

#### Umgwaqo Wangaphakathi u-195: Umgwaqo Wesifunda u-577 - Isikole i-Mowbray (DC24)

Usukela enhlanganweni yawo nomgwaqo wesifunda u-577, uqhubeke ubheke eningizimu-mpumalanga phezu kwase-Burleigh No. 1863, Canema No. 1881, Baviaans Krans No. 1981 kanye nase-Mowbray No. 2088, uphele esikoleni i-Mowbray.

#### Local Road 207: Main Road 608 – Uitkomst (DC 43)

From its junction with Main Road 608 near the St Michaels School, proceeding in a general northerly direction over Kruis Spruit No. 248, crosses the aManzamnyama and the Manzimnyama Rivers, terminating at the common boundary of Kruis Spruit No. 248 and Uitkomst No. 249.

#### Umgwaqo Wangaphakathi u-207: Umgwaqo Omkhulu u-608 - Uitkomst (DC 43)

Usukela enhlanganweni yawo nomgwaqo omkhulu u-608 eduze kanye nesikole i-St Michaels, uqhubeke ubheke enyakatho phezu kwase Kruis Spruit No. 248, uwele imifula aManzamnyama kanye neManzimnyama, uphele emngceleni ophakathi kwe-Kruis Spruit No. 248 ne-Uitkomst No. 249.

#### Local Road 214: Main Road 205 Section 1 – Tributary of the Ngagane River (DC25)

From its junction with Main Road 205-1 east of Stellasiekop, proceeding in a general south-westerly direction over Caherbarnagh No. 12012 and Schiet Nek No. 3302, terminating west of a tributary of the Ngagane River.

### Umgwaqo Wangaphakathi u-214: Umgwaqo Omkhulu u-205 Isigaba 1 – Umfula iNgagane (DC25)

Usukela enhlanganweni yawo nomgwaqo omkhulu u-205-1, ubheke eningizimu-ntshonalanga phezu kwe Caherbarnagh No. 12012 kanye nase Schiet Nek No. 3302, uphele entshonalanga yomfudlana ongenela kumfula iNgagane.

## Local Road 311: Main Road 176 – Zypher Fontein (DC22 & DC23)

From its junction with Main Road 176 near iMpakwini, proceeding in a general south-westerly direction over Blaauw Krans No. 1123, crossing the uGongolo River, continuing parallel to the uMngwenya River, entering Zypher Fontein No. 1212, continuing parallel to a tributary of the uMngwenya River, terminating on Zypher Fontein No. 1212 near the uMngwenya River tributary.

#### Umgwaqo Wangaphakathi u-311: Umgwaqo Omkhulu u-176 - Zypher Fontein (DC22 & DC23)

Usukela enhlanganweni yawo noMgwaqo Omkhulu u-176 eduze naseMpakwini, uqhubeke ubheke eningizimu-ntshonalanga phezu kweBlaauw Krans No. 1123, uwele umfula uGongolo, uhambe ngokuqondana nomfula uMngwenya, ungene eZypher Fontein No. 1212, uqhubeke uhambe ngokuqondana nomfudlana ongenela kumfula uMngwenya, uphele eZypher Fontein No. 1212 eduze komfudlana ongenala kumfula uMngwenya.

### Local Road 321: Local Road 150 - Ncunjane (DC23)

From its junction with Local Road 150, just west of the iSikhehlenga River, proceeding in a general southwesterly direction over Koorn Spruit No. 4355, changing to a general westerly direction, entering Ncunjane No. 16872, terminating near the common boundary of Ncunjane No. 16872 and Aston Lodge No. 13072.

## Umgwaqo wangaphakathi u-321: Umgwaqo wangaphakathi u-150 - Ncunjane (DC23)

Usukela enhlanganweni yawo nomgwaqo wangaphakathi u-150, entshonalanga yomfula iSikhehlenga, ubheke eningizimu-ntshonalanga phezukwe Koorn Spruit No. 4355, ujike ubheke entshonalanga, ungene eNcunjane No. 16872, uphele enduze komngcele ophakathi kweNcunjane No. 16872 ne Aston Lodge No. 13072.

#### Local Road 324: Main Road 293 - Wykom (DC26)

From its junction with Main Road 293 near the common boundary of Zilverklip No. 351 and Geluk No. 545, proceeding in a general south-westerly direction over Geluk No. 545, passing the Verdrukt School, entering Wykom No. 158, terminating near Wykom.

## Umgwaqo Wangaphakathi u-324: Umgwaqo Omkhulu u-293 - Wykom (DC 26)

Usukela enhlanganweni yawo nomgwaqo omkhulu u-293 eduze komngcele ophakathi kwe-Zilverklip No. 351 kanye ne-Geluk No. 545, uqhubeke ubheke eningizimu-ntshonalanga ohezu kwase-Geluk No. 545, udlule isikole i-Verdrukt, ungene e-Wykom No. 158, uphele eduze kwase-Wykom.

## Local Road 343: District Road 436 - Stonton (DC24)

From its junction with District Road 436 at the common boundary of Lot W No. 8610 and Eastkeal No. 5138, proceeding in a general south-easterly direction over Eastkeal No. 5138, terminating at the common boundary of Eastkeal No. 5138 and Stonton No. 3691.

### Umgwaqo Wangaphakathi u-343: Umgwaqo Wesifunda u-436 - Stonton (DC24)

Usukela enhlanganweni yawo nomgwaqo Wesifunda u-436 kumngcele ophakathi kwase Lot W No. 8610 kanye nase Eastkeal No. 5138, uqhubeke ubheke ngase ningizimu-mpumalanga phezu kwase Eastkeal No. 5138, uphele kumngcele ophakathi kwase Eastkeal nase Stonton No. 3691.

## Local Road 349: Main Road 575 – Deep Dene (DC22)

From its junction with Main Road 575, proceeding in a general north-westerly direction over Beaulieu Estate No. 1412, passing Hazeldene and the Richmond Chest Hospital, terminating at the common boundary of Beaulieu Estate No. 1412 and Deep Dene No. 13863.

## Umgwaqo Wangaphakathi u-349: Umgwaqo Omkhulu u-575 – Deep Dene (DC22)

Usukela enhlanganweni yawo nomgwaqo omkhulu u-575, uqhubeke ubheke enyakatho-mpumalanga phezu kwase- Beaulieu Estate No. 1412, udlule eHazeldene kanye nesibhedlela i-Richmond, uphele emngceleni ophakathi kwase- Beaulieu Estate No. 1412 kanye ne-Deep Dene No. 13863.

## Local Road 385: Main Road 371 – Ekukanyeni (DC 22)

From its junction with Main Road 371, proceeding in a general easterly direction over Ekukanyeni No. 2588, terminating at the western boundary of Lot 38 Ekukanyeni No. 2588.

## Umgwaqo Wangaphakathi u-385: Umgwaqo Omkhulu u-371 – Ekukaanyeni (DC22)

Usukela enhlanganweni yawo nomgwaqo omkhulu u-371, uqhubeke ubheke empumalanga phezu kwase Ekukanyeni No. 2588, uphele ngase ntshonalanga emnceleni ka Lot 38 Ekukangeni No. 2588.

#### Local Road 395: Main Road 27 Section 2 – Glen School (DC22)

From its junction with Main Road 27-2, proceeding in a general north-easterly direction over Lot FP 154 No. 7482, Westlynn No. 10304, Lot FP 188 No. 10740 and Lot FP 10 No. 10122, changing to a general south-easterly direction, running parallel to the Lotheni River, over The Glen No. 6320 and Lot FP 20 No. 9395 and Carmel No. 9405, terminating at the Glen School.

## Umgwaqo Wangaphakathi u-395: Umgwaqo Omkhulu u-27 Isiqaba 2 – Isikole iGlen (DC22)

Usukela enhlanganweni yawo nomgwaqo omkhulu u-27-2, uqhubeke ubheke enyakatho-mpumalanga phezu kwase-Lot FP 154 No. 7482, Westlynn No. 10304, Lot FP 188 No. 10740 nase Lot FP 10 No. 10122, ujike ubheke eningizimu mpumalanga, ugudle umfula iLotheni, uhambe phezu kwase The Glen No. 6320 nase Lot FP 20 No. 9395 kanye nase Carmel No. 9405, uphele esikoleni iGlen.

#### Local Road 423: Main Road 451 – Main Road 470 (DC 27)

From its junction with Main Road 451, proceeding in a general easterly direction over Reserve No. 12 No. 15832, terminating at its junction with Main Road 470.

## Umgwaqo Wangaphakathi u-423: Umgwaqo Wesifunda u-451 – Umgwaqo Wesifunda u- 470 (DC27)

Usukela enhlanganweni yawo nomgwaqo wesifunda u-451, uqhubeke ubheke empumalanga phezu kuka Reserve No. 12 No. 15832, uphele enhlanganweni yawo nomgwaqo wesifunda u- 470.

## Local Road 425: Main Road 234 - KwaLindizwe (DC26)

From its junction with Main Road 234, proceeding in a general south-easterly direction over the Reserve No. 12 No. 15832, passing the Mawubane School, terminating within the KwaLindizwe area near a tributary of the Mbila River.

#### Umgwaqo Wangaphakathi u-425: Umgwaqo Omkhulu u-234 - KwaLindizwe (DC26)

Usukela enhlanganweni yawo nomgwaqo omkhulu u-234, uqhubeke ubheke eningizimu-mpumalanga phezu kwase-Reserve No. 12 No. 15832, udlule isikole iMawubane, uphele ngaphakathi kwendawo yaKwaLindizwe eduze komngenelo womfula uMbila.

## Local Road 426: Main Road 234 - Bhanganomo (DC26)

From its junction with Main Road 234, proceeding in a general south-easterly direction over the Reserve No. 12 No. 15832, passing through Bhanganomo, terminating within the Bhanganomo area.

## Umgwaqo Wangaphakathi u-426: Umgwaqo Omkhulu u-234 – Bhanganomo (DC26)

Usukela enhlanganweni yawo noMgwaqo Omkhulu u-234, ubheke e ningizimu-mpumalanga phezu kwe-Reserve No. 12 No. 15832, unqamule e Bhanganomo, uphele maphakathi nendawo yase Bhanganomo.

## Local Road 427: Main Road 52-3 – KwaMememe (DC26)

From its junction with Main Road 52-3, proceeding in a general north-easterly direction over Reserve No. 12 No. 15832, terminating at its junction with District Road 2291 near KwaMememe.

#### Umgwaqo Wangaphakathi u-427: Umgwaqo Omkhulu u-52-3 - KwaMememe (DC26)

Usukela enhlanganweni yawo nomgwaqo omkhulu u-52-3, uqhubeke ubheke enyakatho-mpumalanga phezu kwase Reserve No. 12 No. 15832, uphele enhlanganweni yawo nomgwaqo wesifunda u-2291 eduze naKwaMememe.

### Local Road 428: Esigwegweni – KwaMateni (DC26)

From its junction with Main Road 52-2 east of Esigwegweni, proceeding in a general southerly direction over Reserve No. 12 No. 15832, crossing the KwaNjinwayo and the KwaYokoyoko Rivers, passing KwaGcobamadolo, changing to a general north-easterly direction, passing KwaMateni, terminating at its junction with Main Road 735, near KwaMateni.

## Umgwaqo Wangaphakathi u-428: Esigwegweni – KwaMateni (DC26)

Usukela enhlanganweni yawo nomgwaqo omkhulu u-52-2 empumalanga yase Esigwegweni, uqhubeke ubheke eningizimu phezu kuka Reserve No. 12 No. 15832, uwele imifula iKwaNjinwayo kanye

neKwaYokoyoko, udlule KwaGcobamadolo, ujike ubheke enyakatho-mpumalanga, udlule KwaMateni, uze uphele enhlangweneni yawo nomgwaqo omkhulu u-735, eduze naKwaMateni.

#### Local Road 431: District Rad 1719 – Ntongana (DC26)

From its junction with District Road 1719 near Ogedhleni, proceeding in a general north-westerly direction, over Stedham No. 16504 and Boschhoek No. 489, changing to a general south-westerly direction, re-entering Stedham No. 16504, entering Welgevonden No. 29, passing through the Ntongana area, terminating on Welgevonden No. 29.

### Umgwaqo Wangaphakathi u-431: UmgwaqoWesifunda u-1719 - Ntongana (DC26)

Usukela enhlanganweni yawo nomgwaqo Wesifunda u-1719 eduze nase Ogedhleni, ubheke enyakathontshonalanga, phezu kweStedham No. 16504 neBoschhoek No. 489, ujike ubheke eningizimu-ntshonalanga, uphinde ungene eStedham No. 16504, ungene eWelgevonden No. 29, unqamule endaweni yaseNtongana, uphele eWelgevonden No. 29.

### Local Road 442: District Road 2101 - Woodstock Dam (DC23)

From its junction with District Road 2101 near the Indanyana School within Rookdale, proceeding in a south-westerly direction over Crowfield No. 8854 and Rookdale No. 8855, terminating at the Woodstock Dam.

## Umgwaqo Wangaphakathi u-442: Umgwaqo Wesifunda u-2101 - Idamu iWoodstock (DC23)

Usukela enhlanganweni yawo nomgwaqo Wangaphakathi u-2101 eduze nesikole Indanyana eRookdale, uqhubeke ubheke eningizimu-ntshonalanga phezu kweCrowfield No. 8854 ne Rookdale No. 8855, uphele edamini iWoodstock.

## Local Road 444: Main Road 394 - District Road 1256 (DC23)

From its junction with Main Road 394 in between the Emmaus and the Enyonyane areas, proceeding in a general south-westerly direction over the Emmaus Mission Reserve No. 6864, Emmaus No. 8011 and again over the Emmaus Mission Reserve No. 6864, passing through the Emmaus area, over the Upper Tugela Location No. 4794, running parallel to the Situlwane River and crossing the Ngazamani River, over Conniston No. 8825 and Broughton No. 8826, crossing the Situlwane River, changing to a general north-easterly direction, again over Conniston No. 8825 and the Upper Tugela Location No. 4794, changing to a general north-westerly direction, terminating at its junction with District Road 1256 within the Situlwane area.

## Umgwaqo Wangaphakathi u-444: Umgwaqo Omkhulu u-394 – Umgwaqo Wesifunda u-1256 (DC23)

Usukela enhlanganweni yawo nomgwaqo omkhulu u-394 phakathi kwezindawo zase-Emmaus kanye nase-Enyonyane, uqhubeke ubheke eningizimu-ntshonalanga phezu kwase-Emmaus Mission Reserve No. 6864, Emmaus No. 8011 uphinde ungene e-Emmaus Mission Reserve No. 6864, udlule endaweni yase-Emmaus, phezu kwase-Upper Tugela Location No. 4794, uhambe ngokuqondana nomfula uSitulwane, uwele umfula uNgazamani, phezu kwase-Conniston No. 8825 kanye nase-Broughton No. 8826, uwele umfula uSitulwane, ujike ubheke enyakatho-mpumalanga, uphinde ungene e-Conniston No. 8825 kanye nase-Upper Tugela Location No. 4794, ujike ubheke enyakatho-ntshonalanga, uphele enhlanganweni yawo nomgwaqo wesifunda u-1256 ngaphakathi kwendawo yaseSitulwane.

## Local Road 456: Main Road 319 – Ezakheni (DC23)

From its junction with Main Road 319, proceeding in a general south-easterly direction over Ezakheni No. 16863 and Qinisa No. 15312, changing to a general north-easterly direction, passing the Qinisa School, changing to a north-westerly direction, running parallel to the Klip River in a general south-westerly then northerly direction, re-entering Ezakheni No. 16863, changing to a general south-westerly direction, terminating at its junction with itself.

## Umgwaqo Wangaphakathi u-456: Umgwaqo Omkhulu u-319 – Ezakheni (DC23)

Usukela enhlanganweni yawo nomgwaqo Omkhulu u-319, uqhubeke ubheke eningizimu-mpumalanga phezu kwe-Ezakheni No. 16863 neQinisa No. 15312, ujike ubheke enyakatho-ntshonalanga, udlule isikole iQinisa, ujike ubheke enyakatho-ntshonalanga, uhambe ngokuqondana nomfula iKlip, ubheke eningizimuntshonalanga bese ubheka enyakatho, uphinde ungene e-Ezakheni No. 16863, ujike ubheke eningizimuntshonalanga, uphele enhlanganweni yawo nawo uqobo.

#### Local Road 457: District Road 1275 – Local Road 2568 (DC23)

From its junction with District Road 1275, proceeding in a general northerly then easterly direction through the Sahlumbe area, over Drift No. 1286, entering Ravine No. 9201, changing to a general north-westerly direction, running alongside a tributary of the Tugela River, entering Masemeseme No. 8483, terminating at its junction with Local Road 2568.

## Umgwaqo Wangaphakathi u-457: Umgwaqo Wesifunda u-1275 – Umgwaqo Wangaphakathi u-2568 (DC23)

Usukela enhlanganweni yawo nomgwaqo Wesifunda u-1275, uqhubeke ubheke enyakatho bese ubheka empumalanga, unqamula endaweni yase Sahlumbe, phezu kweDrift No. 1286, ungene eRavine No. 9201, ujike ubheke enyakatho-ntshonalanga, uhambisane nomfudlana ongenela emfuleni uTugela, ungene eMasemeseme No. 8483, uphele enhlanganweni yawo nomgwaqo Wangaphakathi u-2568.

#### Local Road 474: Main Road 19 – Hlatikulu River (DC23)

From its intersection with Main Roads 19 and 28-1, proceeding in a general south-westerly direction over Forest Lodge No. 6009, running parallel to the Hlatikulu River, passing the Hlatikulu Dam, entering Camewood No. 5965, passing through the Came Wood area, over Pumalanga No. 14313, re-entering Camewood No. 5965, passing the Insonge School, entering Wakkerfontein No. 5160, terminating at the Hlatikulu River.

### Umgwaqo Wangaphakathi u-474: Umqwaqo Omkhulu u-19 – Umfula iHlatikulu (DC23)

Usukela enhlanganweni yawo nomgwaqo omkhulu u-19 no-28-1, uqhubeke ubheke eningizimu-ntshonalanga phezu kwase Forest Lodge No. 6009, uhambe ngokuqondana nomfula iHlathikulu, udlule idamu iHlathikulu, ungene eCamewood No. 5965, unqamule endaweni yaseCame Wood, phezu kwePumalanga No. 14313, uphinde ungene eCamewood No. 5965, udlule isikole Insonge, ungene eWakkerfontein No. 5160, uphele emfuleni iHlatikulu.

## Local Road 523: District Road 2042 – Local Road 596 (DC28)

From its junction with District Road 2042, proceeding in a general westerly direction over Reserve No. 21 No. 15841, entering Oliver's Mount No. 11555, crossing the Mpushini River, terminating at its junction with Local Road 596.

# Umgwaqo Wangaphakathi u-523: Umgwaqo Wesifunda u-2042 – Umgwaqo Wangaphakathi u-596 (DC28)

Usukela enhlanganweni yawo nomgwaqo wesifunda u-2042, uqhubeke ubheke entshonalanga phezu kuka Reserve No. 21 No. 15841, uwele umfula iMpushini, uphele enhlanganweni yawo nomgwaqo wangaphakathi u-596.

#### Local Road 542: District Road 675 – Local Road 541 (DC27)

From its junction with District Road 675 at Nibela, proceeding in a general south-easterly direction over Reserve No. 1 No. 7638, running parallel to and north of the Wetlands Park No. 17456 boundary, terminating at its junction with Local Road 541 within the KwaNibela area.

## Umgwaqo Wangaphakathi u-542: Umgwaqo Wesifunda u-675 – Umgwaqo Wangaphakathi u-541 (DC27)

Usukela enhlanganweni yawo nomgwaqo wesifunda u-675, uqhubeke ubheke eningizimu-mpumalanga phezu kuka Reserve No. 1 No. 7638, uhambe n gokulingana nomngcele wase Wetlands Park No. 17456, uphele enhlanganweni yawo nomgwaqo wangaphakathi u-541 KwaNibela.

#### Local Road 543: Local Road 541 – Local Road 542 (DC27)

From its junction with Local Road 541 within the Qomukuphila area, proceeding in a general south-westerly direction over Reserve No. 1 No. 7638, passing the Qomukuphila School, terminating at its junction with Local Road 542.

# Umgwaqo Wangaphakathi u-543: Umgwaqo Wangaphakathi u-541 – Umgwaqo Wangaphakathi u-542 (DC27)

Usukela enhlanganweni yawo nomgwaqo wangaphakathi u-541 eQomukuphila, uqhubeke ubheke eningizimu-ntshonalanga phezu kuka Reserve No. 1 No. 7638, udlule isikole iQomukuphila, uphele enhlanganweni yawo nomgwaqo wangaphakathi u-542.

#### Local Road 544: Local Road 541 (north) - Local Road 541 (south) (DC27)

From its junction with Local Road 541 (north) near the Nibela School, proceeding in a general westerly then south-westerly direction, over Reserve No. 1 No. 7638, changing to a general south-easterly direction, terminating at its junction with Local Road 541 (south).

# Umgwaqo Wangaphakathi u-544: Umgwaqo Wangaphakathi u-541(enyakatho) – Umgwaqo Wangaphakathi u-541 (eningizimu) (DC 27)

Usukela enhlanganweni yawo nomgwaqo Wangaphakathi u-541 (enyakatho), eduze nesikole iNibela, uqhubeke ubheke ngase ntshonalanga uphinde ubheke ngase ningizimu-ntshonalanga, phezu kuka Reserve No. 1 No.7638, ujike ubheke ngase ningizimu-mpumalanga, uphele enhlanganweni yawo nomgwaqo Wangaphakathi u-541 (eningizimu).

## Local Road 586: District Road 135 – Matigulu River (DC28)

From its junction with District Road 135 near the Imfihlo School, proceeding in a general south-westerly direction over Reserve No. 21 No. 15841, passing the Trig. Beacon No. 114, changing to a general south-easterly direction, passing the Siphezi School, running parallel to the Matigulu River, changing to a general north-easterly direction, terminating near the Matigulu River.

## Umgwaqo Wangaphakathi u-586: Umgwaqo Wesifunda u-135 – Umfula iMatigulu (DC28)

Usukela enhlanganweni yawo nomgwaqo wesifunda u-135 eduze nesikole Imfihlo, uqhubeke ubheke eningizimu-ntshonalanga phezu kuka Reserve No. 21 No. 15841, udlule isikhonkwane No. 114, ujike ubheke eningizimu-mpumalanga, udlule isikole Isiphezi, uhambe ngokulingana nomfula iMatigulu, ujike ubheke enyakatho-mpumalanga, uphele eduze nomfula iMatigulu.

#### Local Road 625: Main Road 106 - Mdlebe Ntshona Street (DC28)

From its junction with Main Road 106, proceeding in a general south-westerly direction over Reserve No. 10 No. 15830, passing the Matamzana Dube School, changing to a general south-easterly direction, passing the Gobandlovu School, crossing the Mzingwenya River, terminating at its junction with Mdlebe Ntshona Street.

#### Ugwaqo Wangaphakathi u-625: Umgwaqo Omkhulu u-106 – Umgwaqo uMdlebe Ntshona (DC28)

Usukela enhlanganweni yawo nomgwaqo omkhulu u-106, uqhubeke ubheke eningizimu-ntshonalanga phezu kuka Reserve No. 10 No. 15830, udlule isikole iMatamzana Dube, ujike ubheke eningizimu-mpumalanga, udlule isikole iGobandlovu, uwele umfula uMzingwenya, uphele enhlanganweni yawo nomgwaqo uMdlebe Ntshona.

## Local Road 877: Main Road 752 (On-Line) – Emakhwabe School (DC24 & DC28)

From its intersection with Main Road 752 (On-Line) near the Qhobo School, proceeding in a general south-westerly direction over Reserve No. 19 No. 15839, terminating at its junction with District Road 878 near the Emakhwabe School.

# Umgwaqo wangaphakathi u-877: Umgwaqo omkhulu ohlongozwayo o-752 – Isikole Emakhwabe (DC 24 & DC 28)

Usukela enhlanganweni yawo nomgwaqo omkhulu ohlongozwayo u-752 eduze nesikole iQhobo, uqhubeke ubheke eningizimu-ntshonalanga phezu kuka Reserve No. 19 No. 15839, uphele enhlanganweni yawo nomgwaqo wesifunda u-878 eduze nesikole Emakhwabe.

#### Local Road 1036: District Road 1531 – Sakhumuzi School (DC 29)

From its junction with District Road 1531, proceeding in a general south-easterly direction over Langespruit No. 1180, terminating at the entrance of the Sakhumuzi School.

## Umgwaqo Wangaphakathi u-1036: Umgwaqo Wesifunda u-1531 – Isikole iSakhumuzi (DC29)

Usukela enhlanganweni yawo nomgwaqo wesifunda u-1531, uqhubeke ubheke eningizimu-mpumalanga phezu kwase Langespruit No. 1180, uphele esangweni lesikole iSakhumuzi.

### Local Road 1045: Main Road 15-1 – Tugela Location (DC29)

From its junction with Main Road 15-1 near the Woshi River and east of Evuleka, proceeding in a general north-westerly direction over Tugela Location No. 4674, terminating on Tugela Location No. 4674.

## Umgwaqo Wangaphakathi u-1045: Umgwaqo Omkhulu u-15-1 – Tugela Location (DC29)

Usukela enhlanganweni yawo nomgwaqo omkhulu u-15-1 eduze komfula uWoshi kanye nempumalanga yase-Evuleka, uqhubeka ubheke enyakatho-ntshonalanga phezu kwase-Tugela Location No. 4674, uphele phezu kwe-Tugela Location No. 4674.

## Local Road 1060: Klipwal Gold Mine - Simdlangentsha (DC26)

From its junction with District Road 1869 near the Klipwal Gold Mine, proceeding in a general north-easterly direction over Simdlangentsha No. 16956, crossing a stream, terminating on Simdlangentsha No. 16956 south of KwaDlangobe.

### Umgwaqo Wangaphakathi u-1060: Klipwal Gold Mine - Simdlangentsha (DC26)

Usukela enhlanganweni yawo nomgwaqo wesifunda u-1869 eduze nase Klipwal Gold Mine, uqhubeke ubheke ngase nyakatho-mpumalanga phezu kwase Simdlangentsha No. 16956, uwele Umfula, uphele eSimdlangentsha No. 16956 ngase ningizimu yaKwaDlangobe.

## Local Road 1221: KwaMahlati – Maqiyana School (DC26)

From its junction with Local Road 1228 near Mbilane, proceeding in a general westerly direction over Reserve No. 20 No.15840, terminating at the Maqiyana School.

## Umgwaqo Wangaphakathi u-1221: KwaMahlati – Maqiyana School (DC26)

Usukela enhlanganweni yawo nomgwaqo wangaphakathi u-1228 eduze naKwaMbilane, uqhubeke ubheke entshonalanga phezu kwase-Reserve No. 20 No. 15840, Uphele esikoleni iMaqiyana.

## Local Road 1259: Main Road 494 - Nseleni River (DC28)

From its junction with Main Road 494 near Bhejane, proceeding in a general south-easterly direction over Reserve No. 5 No. 15824, running parallel to the Railway line, changing to a general south-westerly direction, passing the vicinity of the Izibuko and Bhejane Schools, terminating in the vicinity of the Nseleni River.

## Ugwaqo Wangaphakathi u-1259: Umgwaqo Omkhulu u-494 – Umfula iNseleni (DC28)

Usukela enhlanganweni yawo nomgwaqo omkhulu u-494 eduze naseBhejane, uqhubeke ubheke eningizimumpumalanga phezu kuka Reserve No. 5 No. 15824, uhambe ngokulingana nojantshi wesitimela, ujike ubheke eningizimu-ntshonalanga, udlule bude buduze nezikole Izibuko kanye neBhejane, uphele bude buduze nomfula iNseleni.

#### Local Road 1266: Main Road 700 - Reserve No. 11 (DC28)

From its junction with Main Road 700, proceeding in a general easterly direction over Reserve No. 11 No. 15831, passing the Manzimhlophe School, crossing the KwaMaduma River, changing to a general north-westerly direction, terminating on Reserve No. 11 No. 15831.

## Ugwaqo Wangaphakathi u-1266: Umgwaqo Omkhulu u-700 – Reserve No. 11 (DC28)

Usukela enhlanganweni yawo nomgwaqo omkhulu u-700, uqhubeke ubheke empumalanga phezu kuka Reserve No. 11 No. 15831, udlule isikole iManzimhlophe, uwele umfula Kwamaduma, ujike ubheke enyakatho-ntshonalanga, uphele kuReserve No. 11 No. 15831.

#### Local Road 1303: Main Road 258 (north) – Main Road 258 (south) (DC26)

From its junction with Main Road 258 (north) at the Ikhethelo School within Emondlo, proceeding in a southwesterly direction over Mondlo No. 875, changing to a general south-easterly direction and running parallel to the Mtunjwayo River, entering Enhlahleni No. 782, terminating at its junction with Main Road 258 (south) just north of the Sewerage Works.

# Umgwaqo Wangaphakathi u-1303: Umgwaqo Omkhulu u-258 (nyekatho) – Umgwaqo Omkhulu u-258 (ningizimu) (DC26)

Usukela enhlanganweni yawo nomgwaqo omkhulu u-258 (nyakatho) esikoleni Ikhethelo esise-Emondlo, uqhubeke ubheke eningizimu-ntshonalanga phezu kwase Mondlo No. 875, ujike ubheke eningizimumpumalanga, uhambe ngokuqondana nomfula uMtunjwayo, ungene Enhlahleni No. 782, uphele enhlanganweni yawo nomgwaqo omkhulu u-258 (ningizimu) enyakatho yalapho kuchithwa khona ukungcola.

#### Local Road 1324: Main Road 494 - Gegede School (DC 28)

From its junction with Main Road 494, proceeding in a general northerly direction over Reserve No. 5 No. 15824, passing the Khishwa School in the Mahwanqa area, passing through Kwamendo and Mendu areas, terminating at the Gegede School near the Juba area.

#### Umgwaqo Wangaphakathi u-1702: Umgwaqo Omkhulu u-494 – Esikoleni iGegede (DC28)

Usukela enhlanganweni yawo nomgwaqo omkhulu u-494.uqhubeke ubheke enyakatho phezu kuka Reserve No. 5 No. 15824, udlule isikole iKhishwa eMahwanqa, udlule Kwamendo kanye nase Mendu, uphele esikoleni iGegede eduze naseJuba.

#### Local Road 1344: Ogade School - Ogade (DC23)

From its junction with District Road 1262 near the Ogade School, proceeding in a north-easterly direction over the Upper Tugela Location No. 4794, changing to a general south-easterly direction, crossing the Hoye River, terminating at its junction with Local Road 441 within the Ogade area.

#### Umgwaqo Wesifunda u-1344: Isikole i-Ogade – Ogade (DC23)

Usukela enhlanganweni yawo nomgwaqo wesifunda u-1262 eduze kwesikole i-Ogade, uqhubeke ubheke enyakatho-mpumalanga phezu kwase-Upper Tugela Location No. 4794, ujike ubheke eningizimu-mpumalanga, uwele umfula uHoye, uphele enhlanganweni yawo nomgwaqo wangaphakathi u-441 ngaphakathi kwendawo yase-Ogade.

#### Local Road 1353: Ntili School – Ngubevu River (DC24)

From its junction with Main Road 365 near the Ntili School, proceeding in a general southerly direction over the Klip River Location No. 4665, passing the Ntili School, through the Ndwedwe area, passing the Trig. Beacon No. 238, the Mahedeni School, Mfenuka, passing through the Qamu area, passing the Collessie and Zonyama Schools, terminating at its junction with District Road 1273 near the Ngubevu River.

## Umgwaqo Wesifunda u-1353: Isikole iNtili – Umfula uNgubevu (DC24)

Usukela enhlanganweni yawo nomgwaqo omkhulu u-365 eduze kwesikole iNtili, uqhubeke ubheke eningizimu phezu kwase-Klip River Location No. 4665, udluleisikole iNtili, endaweni yaseNdwedwe, udlule isikhonkwane No. 238, isikole iMahedeni, Mfenuka, udlule endaweni yaseQamu, udlule izikole i-Collessie kanye neZonyama, uphele enhlanganweni yawo nomgwaqo wesifunda u-1273 eduze komfula iNgubevu.

### Local Road 1356: Main Road 6 Section 3 (east) - Main Road 6 Section 3 (west) (DC24)

From its junction with Main Road 6-3 (east) within Mawozini, proceeding in a general south-westerly direction over Entembeni No. 8312, changing to a general north-westerly direction, passing through the Othulini/Lwezulu area, terminating at its junction with Main Road 6-3 (west).

# Umgwaqo Wangaphakathi u-1356: Umgwaqo Omkhulu u-6 Isigaba 3 (empumalanga) – Umgwaqo Omkhulu u-6 Isigaba 3 (entshonalanga) (DC24)

Usukela enhlanganweni yawo noMgwaqo Omkhulu u-6-3 (empumalanga) eMawozini, uqhubeke ubheke eningizimu-ntshonalanga phezu kwase-Entembeni No. 8312, ujike ubheke enyakatho-ntshonalanga, udlule endaweni yase-Othulini/Lwezulu, uphele enhlanganweni yawo noMgwaqo Omkhulu u-6-3 (entshonalanga).

## Local Road 1364: District Road 2443 - Ekuhlakanipheni School (DC25)

From its junction with District Road 2443, proceeding in a north-easterly direction over Springbok Laagte No. 9666, passing the Thathunyawo School, over Donker No. 8455, passing the Spookmill School, entering Spookmill No. 4273, changing to a south-easterly direction, over Kent No. 7935 and Surrey No. 7936, terminating near the Ekuhlakanipheni School.

#### Umgwaqo Wangaphakathi u-1364: Umgwaqo Wesifunda u-2443 – Ekuhlakanipheni School (DC25)

Usukela enhlanganweni yawo noMgwaqo Wesifunda u-2443, uqhubeke ubheke enyakatho-mpumalanga phezu kweSpringbok Laagte No. 9666, udlule iskole iThuthunyawo, phezu kweDonker No. 8455, udlule iskole iSpookmill, ungene eSpookmill No. 4273, ujike ubheke eningizimu-mpumalanga, phezu kwe Kent No. 7935 ne Surrey No. 7936, uphele eduze nesikole i-Ekuhlakanipheni.

## Local Road 1415: District Road 1585 (south) - District Road 1585 (north) (DC 28)

From its junction with District Road 1585 (south), proceeding in a general westerly direction over Lot 287 Empangeni No. 13427, Lot 286 Empangeni No. 13426, entering Lot 285 Empangeni No. 13400, changing to

a general to a north-easterly direction, passing the Trig Beacon No. 231 and the Tshokolwane area, reentering Lot 286 Empangeni No. 13426, terminating on District Road 1585 (north).

### Umgwaqo Wangaphakathi u-1415: Umgwaqo Wesifunda u-1585 (ningizimu) – Umgwaqo Wesifunda u-1585 (nyakatho) (DC 28)

Usukela enhlanganweni yawo nomgwaqo wesifunda u-1585 (ningizimu), uqhubeke ubheke ngasentshonalanga phezu kuka Lot 287 Empageni No. 13427, Lot 286 Empangeni No. 13426, ungene ku Lot 285 Empangeni No. 13400, ujike ubheke enyakatho-mpumalanga, udlule isikhonkwane No. 231 kanye nendawo yase Tshokolwane, uphinde ungene ku Lot 286 Empangeni No. 13426, uphele kuwo Umgwaqo wesifunda u-1585 (nyakatho).

#### Local Road 1417: Main Road 232 - Local Road 1710 (DC 28)

From its junction with Main Road 232, within the KwaSokhulu area, proceeding in a general north-easterly direction over Reserve No. 4 No. 15823, terminating at its junction with Local Road 1710 and Local Road 847.

## Umgwaqo Wangaphakathi u-1417: Umgwaqo Omkhulu u-232 – Umgwaqo Wangaphakathi u-1710 (DC 28)

Usukela enhlanganweni yawo nomgwaqo omkhulu u-232 KwaSokhulu, uqhubeke ubheke eningizimu phezu kuka Reserve No. 4 No. 15823, uphele enhlanganweni yawo nomgwaqo wangaphakathi u-1710 kanye nomgwaqo wangaphakathi u-847

#### Local Road 1420: District Road 1659 - Local Road 1202 (DC 28)

From its junction with District Road 1659 near Obanjeni, proceeding in a general westerly direction over Reserve No. 9 No. 15829, crossing the Nkolongwe River, changing to a general south-westerly direction, terminating at its junction with Local Road 1202.

# Umgwaqo Wangaphakathi u-1420: Umgwaqo Wesifunda u-1659 –Umgwaqo wangaphakathi u-1202 (DC28)

Usukela enhlanganweni yawo nomgwaqo wesifunda u-1659 eduze nase Obonjeni, uqhubeke ubheke entshonalanga phezu kuka Reserve No. 9 No. 15829, uwele umfula iNkolongwe, ujike ubheke eningizimuntshonalanga, uphele enhlanganweni yawo nomgwaqo wangaphakathi u-1202.

#### Local Road 1421: District Road 1583 - Local Road 1709 (DC 28)

From its junction with District Road 1583, within the KwaMawanda area, proceeding in a general northeasterly direction over Reserve No. 11 No. 15831, crossing the Ntombokazi River, terminating at its junction with Local Road 1709.

## Umgwaqo Wangaphakathi u-1421: Umgwaqo Wesifunda u-1583 –Umgwaqo wangaphakathi u-1709 (DC28)

Usukela enhlanganweni yawo nomgwaqo wesifunda u-1563, KwaMawanda, uqhubeke ubheke enyakathompumalanga phezu kuka Reserve No. 11 No. 15831, uwele umfula uNtombokazi, uphele enhlanganweni yawo nomgwaqo wangaphakathi u-1709.

#### Local Road 1427: District Road 280 - Local Road 1567 (DC25)

From its junction with District Road 280, proceeding in a general north-westerly direction, over Klip Rots No. 10958, passing the Enhlanhleni School, over Kemps Hoek No. 4271, over Mount Johanna No. 10987 and Slieve Donald No. 9229, passing the Khalima School, changing to a general westerly direction, over Mourne No. 9168, entering Hill Top No. 9314, passing the Hilltop School, terminating at its junction with Local Road 1567.

## Umgwaqo Wangaphakathi u-1427: Umgwaqo Wesifunda u-280 – Umgwaqo Wangaphakathi u-1567 (DC25)

Usukela enhlanganweni yawo noMgwaqo Wesifunda u-280, uqhubeke ubheke enyakatho-ntshonalanga, phezu kwe Klip Rots No. 10958, udlule isikole i-Enhlanhleni, phezu kwe Kemps Hoek NO. 4271, phezu kwe Mount Johanna No. 10987 ne Slieve Donald No. 9229, udlule isikole iKhalima, ushintshe ubheke entshonalanga phezu kwe Mourne No. 9168, ungene e-Hill Top No. 9314, udlule isikole iHilltop, uphele enhlanganweni yawo noMgwaqo Wangaphakathi u-1567.

### Local Road 1428: Main Road 332 – Zoetfontein (DC25)

From its junction with Main Road 332, proceeding in a general north-westerly direction over Arrarat No. 368 and Mooiplaats No. 352, changing to a general north-easterly direction, running parallel to the Ncamndwana River, over Strydfontein No. 407, crossing the Ncamndwana River, over Doornkloof No. 376, changing to a general north-westerly direction, crossing the Phongolo River, changing back to a general north-easterly direction, over Zoetfontein No. 392, terminating at its junction with a blacktop road (De-Declared Main Road 437) within Zoetfontein No. 392.

## Umgwaqo Wangaphakathi u-1428: Umgwaqo Omkhulu u-332 - Zoetfontein (DC25)

Usukela enhlanganweni yawo nomgwaqo omkhulu u-332, uqhubeke ubheke enyakatho ntshonalanga phezu kwase Arrarat No. 368 kanye nase Mooiplaats No. 352, ujike ubheke enyakatho-mpumalanga, uhambe ngokuqondana nomfula iNcamndwana, phezu kwase Strydfontein No. 407, uwele umfula iNcamndwana, phezu kwase Oornkloof No. 376, ujike ubheke enyakatho-ntshonalanga, uwele umfula uPhongolo, uphinde ubheke enyakatho-mpumalanga, phezu kwase Zoetfontein No. 392, uphele enhlanganweni yawo nomgwaqo wetiyela owavalwa (owawumgwaqo Omkhulu u-437) omaphakathi ne Zoetfontein No. 392.

#### Local Road 1437: Main Road 199 (east) - Main Road 199 (west) (DC26)

From its junction with Main Road 199 (east), proceeding in a general north-easterly direction over Reserve No. 18 No. 15838, passing the Hlathingwe School, changing to a north-westerly direction, passing the Busekhaya School, changing to a general south-westerly direction, terminating at its junction with Main Road 199 (west) near the Trig. Beacon No. 34.

## Umgwaqo Wangaphakathi u-1473: Umgwaqo omkhulu u-199 (Mpumalanga) - Umgwaqo omkhulu u-199 (ntshonalanga) (DC26)

Usukela enhlanganweni yawo noMgwaqo Omkhulu u-199 (Mpumalanga), uqhubeke uye enyakathompumalanga phezu kuka Reserve No 18 No. 15838, udlule isikole iHlathingwe, ujike ubheke enyakathontshonalanga, udlule isikole iBusekhaya, ujike ubheke eningizimu.ntshonalanga, uphele enhlanganweni yawo noMgwaqo Omkhulu u-199 (ntshonalanga) eduze nesikhonkwane No.34.

#### Local Road 1453: Main Road 399 – Local Road 1453 (DC22)

From its junction with Main Road 399 within KwaMntoqotho, proceeding in a general north-westerly direction over Zwaart Kop Location No. 4669, changing to general south-easterly direction, terminating at its junction with itself.

# Umgwaqo Wangaphakathi u-1453: Umgwaqo Omkhulu u-399 – Umgwaqo Wangaphakathi u-1453 (DC22)

Usukela enhlanganweni yawo nomgwaqo omkhulu u-399 phakathi KwaMntoqotho, uqhubeke ubheke enyakatho-ntshonalanga phezu kwase Zwaart Kop Location No. 4669, ujike ubheke eningizimu-mpumalanga, uphele enhlanganweni yawo nawo uqobo.

## Local Road 1482: Main Road 7-2 – District Road 2341 (DC 22)

From its junction with Main Road 7-2 near the KwaGezubuso River, proceeding in a general south-easterly direction over Zwaartkop Location No. 4669, changing to general easterly direction, terminating at its junction with District Road 2341.

## Umgwaqo Wangaphakathi u-1482: Umgwaqo Omkhulu u-7-2 – Umgwaqo Wesifunda u-2341 (DC22)

Usukela enhlanganweni yawo nomgwaqo omkhulu u-7-2 eduze nomfula KwaGezubuso, uqhubeke ubheke eningizimu-mpumalanga phezu kwase Zwaartkop Location No. 4669, ujike ubheke empumalanga, uphele enhlanganweni yawo nomgwaqo wesifunda u-2341.

#### Local Road 1500: Main Road 26 - Manyavu No. 16547 (DC 22)

From its junction with Main Road 26 near the Mgeni River, proceeding in a general south-westerly direction over Inanda Location No. 4675 and Manyavu No. 16547, changing to a north-easterly direction and reentering Inanda Location No. 4675, then changing back to a south-westerly direction and re-entering Manyavu No. 16547, terminating at the turning circle on Manyavu No. 16547.

## Umgwaqo Wangaphakathi u-1500: Umgwaqo Omkhulu u-26 – Manyavu No. 16547 (DC22)

Usukela enhlanganweni yawo nomgwaqo omkhulu u-26 eduze nomfula uMgeni, uqhubeke ubheke eningizimu-ntshonalanga phezu kwase Inanda Location No. 4675 kanye noManyavu No. 16547, ujike ubheke enyakatho-mpumalanga, uphinde futhi ungene ku-Inanda Location No. 4675, ujike ubheke eningizimu-

ntshonalanga futhi, uphinde futhi ungene kuManyavu No. 16547, uphele esiyingini esijikayo kuManyavu No. 16547.

#### Local Road 1516: District Road 158 - Mthombowolwazi School (DC22)

From its junction with District Road 158, proceeding in a general south-westerly direction, over Inhlazuka View A No. 5356, entering Inhlazuka No. 11062, changing to a general south-easterly direction, running alongside the Ngwegwe River, changing to a north-easterly direction, terminating at the Mthombolwazi School.

## Umgwaqo Wangaphakathi u-1516: Umgwaqo Wesifunda u-158 – Isikole uMthombowolwazi (DC22)

Usukela enhlanganweni yawo nomgwaqo wesifunda u-158, uqhubeke ubheke eningizimu-ntshonalanga phezu kwase Inhlazuka View A No. 5356, ungene ku-Inhlazuka No. 11062, ujike ubheke eningizimu-mpumalanga, uhambisane nomfula iNgwegwe, ujike ubheke enyakatho-mpumalanga, uphele esikoleni uMthombowolwazi.

#### Local Road 1522: Lucitania – Onbekend (DC23)

From its junction with Local Road 1289 within Lusitania, proceeding in a general north-easterly direction over Onbekend No.1345 and Meyers Hope No. 2 No. 3710, crossing the Sundays River, entering Pangbourne No. 15598, changing to a general south-easterly direction at Meyershoek, over Meyers Hope No. 2 No. 3710 again, re-entering Onbekend No. 1345, terminating on Onbekend No. 1345.

#### Umgwaqo Wangaphakathi u-1522: Lucitania - Onbekend

Usukela enhlanganweni yawo noMgwaqo Wangaphakathi u-1289 eLusitania, uqhubeke ubheke enyakathompumalanga phezu kwe-Onbekend No. 1345 neMeyers Hope No. 2 No 3710, uwele umfula iSundays, ungene ePangbourne No. 15598, ujike ubheke eningizimu-mpumalanga eMeyershoek, phezu kwe Meyers Hope No. 2 No. 3710 futhi, uphinde ungene e-Onbekend No. 1345, uphele e-Onbekend No. 1345.

#### Local Road 1528: District Road 364 - Howe (DC23)

From its junction with District Road 364 near the northern boundary of Shady Glen No. 11591, proceeding in a general north-easterly direction over Howe No. 5453, terminating on Howe No. 5453.

## Umgwaqo Wangaphakathi u-1528: Umgwaqo Wesifunda u-364 – Howe (DC23)

Usukela enhlanganweni yawo nomgwaqo Wesifunda u-364 eduze nomngcele osenyakatho weShady Glen No. 11591, ubheke enyakatho-mpumalanga phezu kwe Howe No. 5453, uphele eHowe No. 5453.

#### Local Road 1537: National Road 2 Section 32 (east) - National Road 2 Section32 (west) (DC26)

From its junction with National Road 2-32 (east) near the Ozweni School, proceeding in a general northwesterly direction over Simdlangentsha No. 16956, crossing the Sipandlule River, entering Beginsel No. 56, crossing the Sipandlule River, changing to a north-easterly direction, again crossing the Sipandlule River, terminating at its junction with National Road 2-32 (west).

## Umgwaqo Wangaphakathi u-1537: Umgwaqo kazwelonke u-2 isigaba 32 (empumalanga) – umgwaqo kazwelonke u-2 isigaba 32 (entshonalanga) (DC26)

Usukela enhlanganweni yawo nomgwaqo kaZwelonke u-2 isigaba 32 (empumalanga) eduze nesikole Ozwathini, uqhubeke ubheke ngase nyakatho-ntshonalanga phezu kwase Simdlangentsha No. 16956, uwele umfula iSipandlule, ungene ku Beginsel No. 56, ujike ubheke enyakatho-mpumalanga, uphinde uwele umfula iSipandlule, uphele enhlanganweni yawo nomgwaqo kazwelonke u-2 isigaba 32 (entshonalanga).

### Local Road 1545: District Road 1844 - District Road 2141 (DC26)

From its junction with District Road 1844 near the Manyandeni School, proceeding in a general easterly direction over Simdlangentsha No. 16956, crossing the Mtokotshwela River, terminating at its junction with District Road 2141.

# Umgwaqo Wangaphakathi u-1545: Umgwaqo Wesifunda u-1844 - Umgwaqo Wesifunda u-2141 (DC26)

Usukela enhlanganweni yawo nomgwaqo wesifunda u-1844 eduze isikola iManyandeni, uqhubeke ubheke empumalanga phezu kwase-Simdlangentsha No. 16956, uwele umfula uMtokotshwela, uphele enhlanganweni yawo nomgwaqo wesifunda u-2141.

#### Local Road 1551: District Road 1865 - Sizakala School (DC26)

From its junction with District Road 1865 near the Spekboom River, proceeding in a general south-easterly direction over Simdlangentsha No. 16956, passing the Sizakala School, terminating south of the Sizakala School.

#### Umgwaqo Wangaphakathi u-1551: Omgwaqo Wesifunda u-1865 - Isikole iSizakala (DC26)

Usukela enhlanganweni yawo nomgwaqo wesifunda u-865 eduze nomfula iSpekboom, ubheke eningizimu mpumalanga phezu kwase Simdlangentsha No. 16956, udlule isikole iSizakala, uphele ezansi nesikole iSizakala.

## Local Road 1552: Main Road 46 Section 3 – Uithoek (DC26)

From its junction with Main Road 46-3 near KwaSilevu, proceeding in a general south-easterly then general north-easterly direction over Uithoek No. 348, terminating within the Uithoek area.

#### Umgwaqo wangaphakathi u-1552: Umgwaqo omkhulu 46 Isigaba 3 – Uithoek

Usukela enhlanganweni yawo nomgwaqo omkhulu u-46-3 eduze KwaSilevu, uqhubeke ubheke eningizimumpumalanga bese ubheka enyakatho-mpumalanga phezu kwe-Uithoek No. 348, uphele endaweni yase-Uithoek.

### Local Road 1560: Main Road 272 – District Road 151 (DC25)

From its junction with Main Road 272 within the Cloneen area, proceeding in a general south-westerly direction over Cloneen No. 7591, entering Diepsluiten No. 4270, crossing the Nqabakutolwa River, terminating at its junction with District Road 151 on the boundary of Annandale No. 2960.

### Umgwaqo wangaphakathi u-1560: Umgwaqo omkhulu u-272 - Umgwaqo wesifunda u-151 (DC25)

Usuka enhlanganweni yawo nomgwaqo omkhulu u-272 endaweni yaseCloneen, ubheke eningizimuntshonalanga phezu kweCloneen No. 7591, ungene eDiepsluiten No. 4270, uwele umfula iNqabakutolwa, uphele enhlanganweni yawo nomgwaqo wesifunda u-151 emngceleni wase Annandale No. 2960.

### Local Road 1563: Main Road 214 – Esitilenga School (DC25)

From its junction with Main Road 214, proceeding in a general easterly direction along the common boundary of Rondekoppie No. 419 and Ruigtefontein No. 54, crossing the Eerstelingspruit, terminating at the Esitilenga School.

## Umgwaqo Wangaphakathi u-1563: Umgwaqo Omkhulu u-214 - iskole i-Esitilenga (DC25)

Usukela enhlanganweni yawo noMgwaqo Omkhulu u-214, uqhubeke ubheke empumalanga phakathi komngcele we-Ronderkoppie No. 419 ne Ruigtefontein No. 54, uwele i-Eerstelingspruit, uphele esikoleni i-Esitilenga.

#### Local Road 1565: Main Road 37 – Vaalbank (DC25)

From its junction with Main Road 37, proceeding in a general south-westerly direction over Hartebeestspruit No. 111, passing the Chanceni School, over Berouw No. 179, passing Berou Noord, over Vaalbank No. 154, passing Stormlaagte, terminating at Vaalbank.

## Umgwaqo Wangaphakathi u-1565: Umgwaqo Omkhulu u-37- Vaalbank (DC25)

Usukela enhlanganweni yawo nomgwaqo omkhulu u-37, uqhubeke ubheke eningizimu-nstonalanga phezu kwase-Hartebeestspruit No. 111, udlule isikole iChanceni, phezu kwase-Berouw No. 179, udlule e-Berou Noord, phezu kwase-Vaalbank No. 154, udlule e-Stormlaagte, uphele e-Vaalbank.

### Local Road 1566: District Road 378 – Pivaans Waterval (DC25)

From its junction with District Road 378, proceeding in a general north-easterly direction over Uitzicht No. 133, Diepkloof No. 17065, and Gelijkwater No. 55, passing Gelykwater, terminating on the common boundary of Gelijkwater No. 55 and Pivaans Waterval No. 267.

#### Umgwaqo Wangaphakathi u-1566: Umgwaqqo Wesifunda u-378 - Pivaans Waterval (DC25)

Usukela enhlanganweni yawo nomgwaqo wesifunda u-378, uqhubeke ubheke enyakatho-mpumalanga, phezu kwase Uitzicht No. 133, Diepkloof No. 17065, kanye nase Gelijkwater No. 55, udlule eGelykwater, uphele kumngcele ophakathi kwase Gelijkwater kanye nase Pivaans Watervaal No. 267.

Local Road 1567: Main Road 38 – District Road 280 (DC25)

From its junction with Main Road 38, proceeding in a general south-easterly direction over Hill Top No. 9314 and Goudine No. 8789, crossing the Sundays River, over Verdriet No. 8828, passing through the Verdriet area, terminating at its junction with District Road 280 near the Lethukuthula and Verdriet Schools.

Umgwaqo Wangaphakathi u-1567: Umgwaqo Omkhulu u-38 – Umgwaqo Wesifunda u-280 (DC25)

Usukela enhlanganweni yawo nomgwaqo omkhulu u-38, uqhubeke ubheke eningizimu-mpumalanga phezu kwase Hill Top No. 9314 nase Goudine No. 8789, uwele umfula uSundays, phezu kwase Vedriet No. 8828, udlule eVerdriet, uphele enhlanganweni yawo nomgwaqo Wesifunda u-280 eduze nezikole iLethukuthula kanye ne Verdriet.

#### Local Road 1568: Main Road 272 – District Road 1339 (DC25)

From its junction with Main Road 272, proceeding in a north-easterly direction over Kaal Vlakte No. 7496, terminating at its junction with District Road 1339 near the south-western boundary of Braakwater No. 7910.

**Umgwaqo Wangaphakathi u-1568: Umgwaqo Omkhulu u-272 – Umgwaqo Wesifunda u-1339 (DC25)** Usukela enhlanganweni yawo nomgwaqo omkhulu u-272, uqhubeke ubheke enyakatho-mpumalanga phezu kwase Kaal Vlakte No. 7496, uphele enhlanganweni yawo nomgwaqo wesifunda u-1339 eduze nomngcele ongase ningizimu-ntshonalanga yase Braakwater No. 7910.

#### Local Road 1570: Main Road 272 – Devon (DC25)

From its junction with Main Road 272, proceeding in a south-easterly direction over Avalon No. 14869, along the southern boundary of The Curragh No. 7589, changing to a north-easterly then south-easterly direction, passing through the Devon area, terminating at the common boundary of The Curragh No. 7589 and Devon No. 7575.

#### Umgwaqo Wangaphakathi u-1570: Umgwaqo Omkhulu u-272 - Devon (DC 25)

Usukela enhlanganweni yawo nomgwaqo omkhulu u-272, uqhubeke ubheke eningizimu-mpumalanga phezu kwase Avalon No. 14869, ugudle umngcele ongase ningizimu yase The Curragh No. 7589, ujike ubheke ngase nyakatho-mpumalanga, udlule indawo yase Devon, uphele kumngcele ophakathi kwase The Curragh No. 7589 nase Devon No. 7575.

#### Local Road 1574: Main Road 296 (north) - Main Road 296 (south) (DC25)

From its junction with Main Road 296 (north) near Milford, proceeding in a north-easterly direction along the common boundary of Flint No. 16849 and Clones No. 7573, passing Cork, changing to a general south-easterly direction, over Mairic No. 15989 and Mullingar No. 10460, passing through Mullingar, over Westport No. 7490, terminating at its junction with Main Road 296 (south) near Nyanyadu.

# Umgwaqo Wangaphakathi u-1574: Umgwaqo Omkhulu u-296 (nyakatho) – Umgwaqo Omkhulu u-296 (ningizimu) (DC25)

Usukela enhlanganweni yawo nomgwaqo Omkhulu u-296 (nyakatho) eduze nase Milford, uqhubeke ubheke enyakatho-mpumalanga ngokulingana nomngcele ophakathi kwase Flint No. 16849 kanye nase Clones No. 7573, udlule eCork, ujike ubheke ngase ningizimu-mpumalanga, phezu kwase Mairic No. 15989 kanye nase Mullingar No. 10460, unqamule eMullingar, phezu kwase Westport No. 7490, uphele enhlanganweni yawo nomgwaqo omkhulu u-296 (ningizimu) eduze nase Nyanyadu.

## Local Road 1583: Main Road 219 (south) – Main Road 219 (north) (DC26)

From its junction with Main Road 219 (south), north of the KwaMbizankulu River, proceeding in a westerly then general north-westerly direction over Ekuhlengeni No. 701, changing to a north-easterly then general easterly direction, terminating at its junction with Main Road 219 (north).

# Umgwaqo Wangaphakathi u-1583: Umgwaqo Omkhulu u-219 (ningizimu) – Umgwaqo Omkhulu u-219 (nyakatho) (DC26)

Usukela enhlanganweni yawo nomgwaqo omkhulu u-219 (ningizimu), ngase nyakatho yomfula uKwambizankulu, uqhubeke ubheke entshonalanga uphinde ubheke enyakatho-ntshonalanga phezu kwase Ekuhlengeni No. 701, ujike ubheke enyakatho-mpumalanga uphinde ubheke ngase mpumalanga, uphele enhlanganweni yawo nomgwaqo omkhulu u-219 (nyakatho).

## Local Road 1584: Main Road 219 - Ongemaakt (DC26)

From its junction with Main Road 219 near Weltevrede, proceeding in a general north-westerly direction over Weltevrede No. 540, entering Ongemaakt No. 301, crossing the Lolazembe River, terminating near Ongemaakt.

### Umgwaqo Wangaphakathi u-1584: Umgwaqo u-219 - Ongemaakt (DC26)

Usukela enhlanganweni yawo nomgwaqo omkhulu u-219 eduze nase Weltevrede, uqhubeke ubheke enyakatho-ntshonalanga phezu kwase Weltevrede No. 540, ungene ku Ongemaakt No. 301, uwele umfula uLolazembe, uphele eduze nase Ongemaakt.

## Local Road 1593: Main Road 49-2 (north) - Main Road 49-2 (south) (DC26)

From its junction with Main Road 49-2 (north) near the most eastern point of the Ngome State Forest, proceeding in a general south-easterly direction over Welverdiend No. 630 and Reserve No. 12 No. 15832, passing through Othandweni, terminating at its junction with Main Road 49-2 (south).

## Umgwaqo Wangaphakathi u-1593: Umgwaqo Omkhulu u-49-2 (enyakatho) – Umgwaqo Omkhulu u-49-2 (eningizimu) (DC26)

Usukela enhlanganweni yawo nomgwaqo omkhulu u-49-2 (enyakatho) eduze nengasempumalanga yehlathi likahulumeni iNgome, uqhubeke ngae ningizimu-mpumalanga phezu kwase Welverdiend No. 630 kanye naku Reserve No. 12 No. 15832, udlule Othandweni, uphele enhlanganweni yawo nomgwaqo omkhulu u-49 isigaba sesi-2 (eningizimu).

### Local Road 1598: Main Road 52-2 - District Road 1818 (DC26)

From its junction with Main Road 52-2 near the Mahlombe School, proceeding in a general north-westerly direction over the Reserve No. 12 No. 15832, passing the Ivuna School and the Trig. Beacon No. 28 at KwaMahlombe, changing to a general northerly direction, passing the Trig. Beacon No. 27 at Usuthu, terminating at its junction with District Road 1818.

## Umgwaqo Wangaphakathi u-1598: Umgwaqo Omkhulu u-52-2 – Umgwaqo Wesifunda u-1818 (DC26)

Usukela enhlanganweni yawo nomgwaqo omkhulu u-52-2 eduze nesikole iMahlombe, uqhubeke ubheke enyakatho-ntshonalanga phezu kwase Reserve No. 12 No. 15832, udlule isikole Ivuna kanye nesikhonkwane No. 28 KwaMahlombe, ujike ubheke enyakatho, udlule isikhonkwane No. 27 kwa Usuthu, uphele enhlanganweni yawo nomgwaqo weisunda u-1818.

#### Local Road 1601: District Road 1825 (west) - District Road 1825 (east) (DC26)

From its junction with District Road 1825 (west) near Mkhaliphi, proceeding in a general north-easterly direction over the Reserve No. 12 No. 15832, passing the Nkalakuthaba School, passing Machibini, the Trig. Beacon No. 42 and Siwela, changing to a general south-easterly direction, terminating at its junction with District Road 1825 (east) near the south-western boundary of Foster No. 1413.

## Local Road 1601: District Road 1825 (entshonalanga) – District Road 1825 (empumalanga) (DC26)

Usukela enhlanganweni yawo nomgwaqo Wesifunda u-1825(entshonalanga) eduze nase Mkhaliphi, uqhubeke ubheke enyakatho-mpumalanga phezu kwase Reserve No. 12 No. 15832, udlule isikole iNkalakuthaba, udlule eMachibini, isikhonkwane No. 42 kanye nase Siwela, ujike ubheke eningizimu-mpumalanga, uphele enhlanganweni yawo nomgwaqo wesifunda u-1825(empumalanga) eduze nomgcele ongase ningizimuntshonalanga naku Foster No. 1413.

## Local Road 1602: Main Road 234 – District Road 1808 (DC26)

From its junction with Main Road 234 near Ngxongwane, proceeding in a general easterly then south-easterly direction, over the Reserve No. 12 No. 15832, passing the Funokwakhe School, terminating at its junction with District Road 1808 within Nkonjeni.

### Umgwaqo Wangaphakathi u-1602: Umgwaqo Omkhulu u-234 – Umgwaqo Wesifunda u-1808 (DC26)

Usukela enhlanganweni yawo nomgwaqo omkhulu u-234 eduze kwase Ngxongwane, uqhubeke ubheke empumalanga uphinde ubheke ngase ningizimu-mpumalanga, phezu kwase Reserve No. 12 No. 15832, udlule isikole iFunokwakhe, uphele enhlanganweni yawo nomgwaqo Wesifunda u-1808 maphakathi nase Nkonjeni.

#### Local Road 1603: Main Road 736 – Sikwebezi River (DC 26)

From its junction with Main Road 736, proceeding in a southerly direction over Reserve No. 12 No. 15832, passing through the Osutu area, changing to a south-easterly direction, terminating at the Sikwebezi River.

#### Umgwaqo Wangaphakathi u-1603: Umgwaqo Omkhulu u-736 – Umfula uSikwebezi (DC26)

Usukela enhlanganweni yawo nomgwaqo omkhulu u-736, uqhubeke ubheke eningizimu phezu kwase-Reserve No. 12 No. 15832, udlule endaweni yase-Osutu, ujike ubheke eningizimu-mpumalanga, uphele emfuleni usikwebezi.

### Local Road 1604: District Road 517 - District Road 1853 (DC 26)

From its junction with District Road 517 near the Tshekhulu School, proceeding in a general south-westerly direction over Reserve No. 12 No. 15832, crossing the Mamfomfota River, terminating at its junction with District Road 1853 near Shalaza.

**Umgwaqo Wangaphakathi u-1604: Umgwaqo Wesifunda u-517 – Umgwaqo Wesifunda u-1853 (DC 26)** Usukela enhlanganweni yawo mongwaqo Wesifunda u-517 eduze nesikole iTshekhulu, uqhubeke ubheke eningizimu-ntshonalanga phezu kuka Reserve No. 12 No. 15832, uwele umfula uMamfomfotha, uphele enhlanganweni yawo nomgwaqo Wesifunda u-1853 eduze nase Shalaza.

#### Local Road 1619: District Road 1203 – Upper Umkomaas Location No. 2 (DC43)

From its junction with District Road 1203 within Ezitendeni at the Dingeka School, proceeding in a general south-westerly direction, over Upper Umkomaas Location No. 2 No. 16416, passing the Mzwendaba School, terminating on the Umkomaas Location No.2 No. 16416 in the Nkwezela area.

# Umgwaqo Wangaphakathi u-1619: Umgwaqo Wesifunda u-1203 – Upper Umkomaas Location No. 2 (DC43)

Usukela enhlanganweni yawo nomgwaqo wesifunda u-1203 Ezitendeni esikoleni iDingeka, uqhubeke ubheke eningizimu-ntshonalanga, phezu kwe-Upper Umkomaas Location No 2 No.16416, udlule isikole uMzwendabe, uphele e-Umkomaas Location No. 2 No. 16416 endaweni yaseNkwezela.

## Local Road 1643: District Road 704 - Berlin (DC 22)

From its junction with District Road 704, proceeding in a general north-easterly direction over Twee Fonteinen No. 5721 and Berlin No. 6353, terminating on the northern boundary of Berlin No. 6353.

#### Umgwaqo Wangaphakathi u-1643: Umgwaqo Wesifunda u-704 - Berlin (DC22)

Usukela enhlanganweni yawo nomgwaqo Wesifunda u-704, uqhubeke ubheke enyakatho-mpumalanga phezu kwase Twee Fonteinen No. 5721 kanye no-Berlin No. 6353, uphele kumngcele osenyakatho we-Berlin No. 6353.

## Local Road 1651: Main Road 127-1 – District Road 1224 (DC22)

From its junction with Main Road 127-1, proceeding in a general north-easterly direction over Impenhle Location No. 4673, passing through Gomane, passing the Siyazama School, terminating at its junction with District Road 1224.

# Umgwaqo Wangaphakathi u-1651: Umgwaqo Omkhulu u-127-1 – Umgwaqo Wesifunda u-1224 (DC22)

Usukela enhlanganweni yawo nomgwaqo omkhulu u-127-1, uqhubeke ubheke enyakatho-mpumalanga phezu kwase Impendle Location No. 4673, udlule isikole iSiyazama, uphele enhlanganweni yawo nomgwaqo wesifunda u-1224.

## Local Road 1654: Main Road 127-1 – Local Road 1655 (DC 22)

From its junction with Main Road 127-1, proceeding in a general south-easterly direction over Impendhle Location No. 4673, running parallel to the Sithunjwana River, changing to a general south-westerly direction, crossing the tributary of the Sithunjwana River, terminating at its junction with Local Road 1655.

## Umgwaqo Wangaphakathi u-1654: Umgwaqo Omkhulu u-127-1 – Umgwaqo Wangaphakathi u-1655 (DC22)

Usukela enhlanganweni yawo nomgwaqo omkhulu u-127-1, uqhubeke ubheke eningizimu- mpumalanga phezu kwase Impendhle Location No. 4673, uhambisane nomfula iSithunjwana, ujike ubheke eningizimu- ntshonalanga, uwele umfudlana ongenela kumfula iSithunjwana, uphele enhlanganweni yawo nomgwaqo wangaphakathi u-1655.

### Local Road 1655: District Road 14 (south) – District Road 14 (north) (DC 22)

From its junction with District Road 14 (south), proceeding in a general easterly direction over Impendle Location No. 4673, changing to general northerly then south-westerly direction, terminating at its junction with District Road 14 (north) near the Matomela and Sithunjwana Schools.

# Umgwaqo Wangaphakathi u-1655: Umgwaqo Wesifunda u-14 (ningizimu) – Umgwaqo Wesifunda u-14 (nyakatho) (DC22)

Usukela enhlanganweni yawo nomgwaqo wesifunda u-14 (ningizimu), uqhubeke ubheke empumalanga phezu kwase Impendle Location No. 4673, ujike ubheke enyakatho uphinde ubheke eningizimu-entshonalanga, uphele enhlanganweni yawo nomgwaqo wesifunda u-14 (nyakatho) eduze nezikole iMatomela kanye neSithunjwana.

### Local Road 1656: Main Road 127-1 - Local Road 1653 (DC 22)

From its junction with Main Road 127-1, proceeding in a general north-easterly direction over Impendhle Location No. 4673, terminating at its junction with Local Road 1653.

# Umgwaqo Wangaphakathi u-1656: Umgwaqo Omkhulu u-127-1 – Umgwaqo Wangaphakathi u-1653 (DC22)

Usukela enhlanganweni yawo nomgwaqo omkhulu u-127-1, uqhubeke ubheke enyakatho-mpumalanga phezu kwase Impendhle Location No. 4673, uphele enhlanganweni yawo nomgwaqo wangaphakathi u-1653.

#### Local Road 1657: District Road 2065 - Local Road 800 (DC 22)

From its intersection with District Road 2065 and Local Road 753, proceeding in a general north-westerly direction over Zwaartkop Location No. 4669, terminating at its junction with Local Road 800.

# Umgwaqo Wangaphakathi u-1657: Umgwaqo Wesifunda u-2065 – Umgwaqo Wangaphakathi u-800 (DC22)

Usukela enhlanganweni yawo nomgwaqo wesifunda u-2065 kanye nomgwaqo wangaphakathi u-753, uqhubeke ubheke enyakatho-ntshonalanga phezu kwase Zwaartkop Location No. 4669, uphele enhlanganweni yawo nomgwaqo wangaphakathi u-800.

#### Local Road 1665: Local Road 1516 - Ezulwini School (DC 22)

From its junction with Local Road 1516, proceeding in a general south-westerly direction over Inhlazuka No. 11062, crossing and running parallel to the Ngwegwe River, entering Mqolombene No. 11054 near the Mkomazi River, and then Lot WS 7 No. 7365, passing the Ezulwini School, terminating on Lot WS 7 No. 7365.

#### Umgwaqo Wangaphakathi u-1665: Umgwaqo Wangaphakathi u-1516 – Isikole Ezulwini (DC 22)

Usukela enhlanganweni yawo nomgwaqo wangaphakathi u-1516, uqhubeke ubheke eningizimu-ntshonalanga phezu kwase Inhlazuka No. 11062, uwele umfula iNgwegwe bese uhamba ngokuqondana nawo lomfula, ungene kuMqolombene No. 11054 eduze nomfula uMkomazi , bese ungena kuLot WS 7 No. 7365 udlule isikole i-Ezulwini, uphele ku Lot WS 7 No. 7365.

#### Local Road 1667: Main Road 235-1 - Main Road 348 (DC 27)

From its junction with Main Road 235-1, proceeding in a general northerly direction over Reserve No. 3 No. 15822, changing to a general easterly direction, crossing the Nyalazi River, terminating at its junction with Main Road 348.

**Umgwaqo Wangaphakathi u-1667: Umgwaqo Omkhulu u-235-1** – **Umgwaqo Omkhulu u-348 (DC27)** Usukela enhlanganweni yawo nomgwaqo omkhulu u-235-1, uqhubeke ubheke enyakatho phezu kuka Reserve No. 3 No. 15822, ujike ubheke empumalanga, uwele Umfula iNyalazi, uphele enhlanganweni yawo nomgwaqo omkhulu u-348.

#### Local Road 1668: National Road 22 – Reserve No. 1 (DC 27)

From its junction with National Road 22, proceeding in a general northerly direction over Reserve No. 1 No. 7638, passing through the Mnqobokazi area and running parallel to the eastern boundary of Kleinpan No. 14182, terminating on Reserve No. 1 No. 7638.

## Umgwaqo Wangaphakathi u-1668: Umgwaqo kaZwelonke u-22 - Reserve No. 1 (DC27)

Usukela enhlanganweni yawo nomgwaqo kaZwelonke u-22, uqhubeke ubheke enyakatho phezu kuka Reserve No. 1 No 7638, unqamule kwaMnqobokazi uhambe ngokulingana nomngcele ongasempumalanga ka Kleinspan No. 14182, uphele ku Reserve No. 1 No. 7638.

### Local Road 1676: District Road 2173 (east) – District Road 2173 (west) (DC22)

From its junction with District Road 2173 (east) near the Msunduze River, proceeding in a general north-westerly direction over Manyavu No. 16547, entering S&T No. 4688, changing to a general south-westerly direction, terminating at its junction with District Road 2173 (west).

## Umgwaqo Wangaphakathi u-1676: Umgwaqo Wesifunda u-2173 (mpumalanga) – Umgwaqo Wesifunda u-2173 (ntshonalanga) (DC22)

Usukela enhlanganweni yawo nomgwaqo wesifunda u-2173 (empumalanga) eduze nomfula uMsunduze, uqhubeke ubheke enyakatho-ntshonalanga phezu kweManyavu No. 16547, ungene e-S&T No. 4688, ujike ubheke eningizimu-ntshonalanga, uphele enhlanganweni yawo nomgwaqo wesifunda u-2173 (entshonalanga).

#### Local Road 1677: Main Road 423 (west) - Main Road 423 (east) (DC 22)

From its junction with Main Road 423 (west) in the vicinity of the Sansikane School at Ophokweni, proceeding in a general north-easterly direction over Manyavu No. 16547, terminating at its junction with Main Road 423 (east).

## Umgwaqo Wangaphakathi u-1677: Umgwaqo Omkhulu u-423 (ntshonalanga) – Umgwaqo Omkhulu u-423 (mpumalanga) (DC22)

Usukela enhlanganweni yawo nomgwaqo omkhulu u-423 (ntshonalanga) bude-buduze nesikole iSansikane e-Ophokweni, uqhubeke ubheke enyakatho-mpumalanga phezu kwase Manyavu No. 16547, uphele enhlanganweni yawo nomgwaqo omkhulu u-423 (mpumalanga).

#### Local Road 1678: Main Road 423 – Manyavu (DC 22)

From its junction with Main Road 423 near the Mgeni River, proceeding in a south-westerly direction over Manyavu No. 16547, terminating on Manyavu No. 16547.

## Umgwaqo Wangaphakathi u-1678: Umgwaqo Omkhulu u-423 - Manyavu (DC22)

Usukela enhlanganweni yawo nomgwaqo omkhulu u-423 eduze nomfula uMgeni, uqhubeke ubheke eningizimu-ntshonalanga phezu kwase Manyavu No. 16547, uphele eManyavu No. 16547.

### Local Road 1683: District Road 1001 (north) – Geina School (DC 22)

From its junction with District Road 1001 (north) within Echibini, proceeding in a south-easterly direction over Goedverwachting No. 1349, changing to south-westerly direction, running along the common boundary of Goedverwachting No. 1349 and Manyavu No. 16547, terminating at its junction with District Road 1001 (south) near the Geina School.

#### Umgwaqo Wangaphakathi u-1683: Umgwaqo Wesifunda u-1001 (enyakatho) – Isikole Gcina (DC22)

Usukela enhlanganweni yawo nomgwaqo wesifunda u-1001 (enyakatho) phakathi Echibini, uqhubeke ubheke ningizimu-mpumalanga phezu kwase Goedverwachting No. 1349, ujike ubheke eningizimu-ntshonalanga, uqhubeke kumngcele ophakathi kweGoedverwachting No. 1349 and neManyavu No. 16547, uphele enhlanganweni yawo nomgwaqo wesifunda u-1001 (eningizimu) eduze nesikole Gcina.

## Local Road 1685: District Road 1000 – District Road 1001 (DC 22)

From its junction with District Road 1000, proceeding in a general easterly direction over Goedverwachting No. 1349, terminating at its junction with District Road 1001.

## Umgwaqo Wangaphakathi u-1685: Umgwaqo Wesifunda u-1000 – Umgwaqo Wesifunda u-1001 (DC22)

Usukela enhlanganweni yawo nomgwaqo wesifunda u-1000, uqhubeke ubheke empumalanga phezu kwase Goedverwachting No. 1349, uphele enhlanganweni yawo nomgwaqo wesifunda u-1001.

#### Local Road 1687: Main Road 26 - Local Road 1136 (DC 22)

From its junction with Main Road 26, proceeding in a south-easterly direction over Mapumulo No. 16546, entering Goedverwachting No. 1349, passing the Mbambangalo School and the Trig. Beacon No. 200, terminating at its junction with Local Road 1136.

# Umgwaqo Wangaphakathi u-1687: Umgwaqo Omkhulu u-26 – Umgwaqo Wangaphakathi u-1136 (DC22)

Usukela enhlanganweni yawo nomgwaqo omkhulu u-26, uqhubeke ubheke eningizimu-mpumalanga phezu kwase Mapumulo No. 16546, ungene ku-Goedverwachting No. 1349, udlule isikole iMbambangalo nesikhonkwana No. 200, uphele enhlanganweni yawo nomgwaqo wangaphakathi u-1136.

#### Local Road 1692: District Road 2262 - Reserve No. 21 (DC28)

From its junction with District Road 2262, in the vicinity of the Ncekuya School, proceeding in a general south-westerly direction over Reserve No. 21 No. 15841, terminating on Reserve No. 21 No. 15841.

## Umgwaqo Wangaphakathi u-1692: Umgwaqo Wesifunda u-2262 –Reserve No. 21 (DC28)

Usukela enhlanganweni yawo nomgwaqo wesifunda u-2262, bude buduze nesikole iNcekuya, uqhubeke ubheke eningizimu-ntshonalanga phezu kuka Reserve No. 21 No. 15841, uphele enhlanganweni yawo kuReserve No. 21 No. 15841.

## Local Road 1693: District Road 356 - Local Road 696 (DC28)

From its junction with District Road 356, proceeding in a general north-easterly direction over Reserve No. 21 No. 15841, changing to a general north-westerly direction, crossing the kuMnyameni and the Mngwenya Rivers, passing the Gqokinsimbi School, changing to a general north-easterly direction, crossing the Matigulu River, terminating at its junction with Local Road 696.

# Umgwaqo Wangaphakathi u-1693: Umgwaqo Wesifunda u-356 –Umgwaqo Wangaphakathi u-696 (DC28)

Usukela enhlanganweni yawo nomgwaqo wesifunda u-356, uqhubeke ubheke enyakatho-mpumalanga phezu kuka Reserve No. 21 No. 15841, ujike ubheke enyakatho-ntshonalanga, uwele imifula ikuMnyameni ne uMngwenya, udlule isikole iGqokinsimbi, ujike ubheke enyakatho-mpumalanga, uwele umfula uMatigulu, uphele enhlanganweni yawo nomgwaqo wangaphakathi u-696.

## Local Road 1694: District Road 1634 - Reserve No. 19 (DC28)

From its junction with District Road 1634 south of Phumuzamaphiko, proceeding in a general north-easterly direction over Reserve No. 19 No. 15839, terminating on Reserve No. 19 No. 15839 within Dlolwana.

## Umgwaqo Wangaphakathi u-1694: Umgwaqo Wesifunda u-1634 – Reserve No. 19 (DC28)

Usukela enhlanganweni yawo nomgwaqo wesifunda u-1634 ngaseningizimu yase Phumuzamaphiko, uqhubeke ubheke enyakatho-mpumalanga phezu kuka Reserve No. 19 No. 15839, uphele kuReserve No. 19 No. 15839 eDlolwana.

## Local Road 1697: Main Road 230 – Ntabankulu (DC 28)

From its junction with Main Road 230, proceeding in a general south-easterly direction over Reserve No. 17 No. 15837, passing Habeni, crossing the Mateku River, terminating on Reserve No. 17 No. 15837 at Ntabankulu.

## Umgwaqo Wangaphakathi u-1697: Umgwaqo Omkhulu u-230 - Ntabankulu (DC28)

Usukela enhlanganweni yawo nomgwaqo omkhulu u-230, uqhubeke ubheke eningizimu-mpumalanga phezu kuka Reserve No. 17 No. 15837, udlule eHabeni, uwele umfula iMateku, uphele kuReserve No. 17 No. 15837 eNtabankulu.

## Local Road 1698: Main Road 16-3 - Main Road 708 (DC28)

From its junction with Main Road 16-3, proceeding in a general easterly direction over Reserve No. 19 No. 15839, changing to a general north-easterly direction, passing the Mpotholo School, terminating at its junction with Main Road 708 at the Amazondi School.

## Umgwaqo Wangaphakathi u-1698: Umgwaqo Omkhulu u-16-3 – Umgwaqo Omkhulu u-708 (DC28)

Usukela enhlanganweni yawo nomgwaqo omkhulu u-1698, uqhubeke ubheke empumalanga phezu kuka Reserve No. 19 No. 15839, ujike ubheke enyakatho-mpumalanga, udlule isikole iMpotholo, uphele enhlanganweni yawo nomgwaqo Omkhulu u-708 eduze nesikole Amazondi.

#### Local Road 1699: Ntshingimphisi – Mzingazi School (DC28)

From its junction with a blacktop road (north) within Ntshingimphisi, proceeding in a general north-westerly direction, over Reserve No. 4 No. 15823, changing to a general south-westerly then to a general south-easterly direction, terminating at its junction with the same blacktop road (south) at the Mzingazi School.

#### Umgwaqo Wangaphakathi u-1699: Ntshingimphisi – Isikole uMzingazi (DC28)

Usukela enhlanganweni yawo nomgwaqo kamasipala oyitiyela (enyakatho) phakathi eNtshingimpisi, uqhubeke ubheke enyakatho-ntshonalanga phezu kuka Reserve No. 4 No. 15823, ujike ubheke enyakathompumalanga uphinde ubheke eningizimu-mpumalanga, uphele enhlanganweni yawo nomgwaqo kamasipala oyitiyela (eningizimu) eduze nesikole iMzingazi.

#### Local Road 1703: District Road 1669 - Reserve No. 7B (DC28)

From its junction with District Road 1669 at Ngwelezana, proceeding in a north-westerly direction over Reserve No. 7B No. 15827, crossing the Lalaneni River, terminating on Reserve No. 7B No. 15827.

#### Umgwaqo Wangaphakathi u-1703: Umgwaqo Wesifunda u-1669 – Reserve No. 7B (DC28)

Usukela enhlanganweni yawo nomgwaqo wesifunda u-1669 eduze nase Ngwelezana, uqhubeke ubheke enyakatho-ntshonalanga phezu kuka Reserve No. 7B No. 15827, uwele umfula iLalaneni, uphele ku Reserve No. 7B No. 15827.

#### Local Road 1706: Local Road 1241 - Nembe River (DC28)

From its junction with Local Road 1241, proceeding in a general south-easterly direction over Reserve No. 21 No. 15841, terminating in the vicinity of the Nembe River.

## Umgwaqo Wangaphakathi u-1706: Umgwaqo Wangaphakathi u-1241 – Umfula u-Nembe (DC28)

Usukela enhlanganweni yawo nomgwaqo wangaphakathi u-1241, uqhubeke ubheke eningizimu-mpumalanga phezu kuka Reserve No. 21 No. 15841, uphele bude buduze nawo umfula uNembe.

#### Local Road 1710: Main Road 232 – District Road 1576 (DC 28)

From its junction with Main Road 232, proceeding in a general north-easterly direction over Reserve No. 4 No. 15823, passing through the Intongonya area, changing to a general north-westerly direction, crossing the KwaMpungose, Ngwenyeni and the Nogatsha Rivers, terminating at its junction with District Road 1576.

### Umgwaqo Wangaphakathi u-1710: Umgwaqo Omkhulu u-232 – Umgwaqo Wesifunda u-1576 (DC 28)

Usukela enhlanganweni yawo nomgwaqo omkhulu u-232, uqhubeke ubheke enyakatho-mpumalanga phezu kuka Reserve No. 4 No. 15823, ujike ubheke enyakatho-ntshonalanga, uwele imifula KwaMpungose, Ngwenyeni kanye noNogatsha, uphele enhlanganweni yawo nomgwaqo wesifunda u-1576.

### Local Road 1712: Main Road 90 - District Road 1633 (DC28)

From its intersection with Main Road 90 and District Road 1572, proceeding in a general northerly direction over Reserve No. 19 No. 15839, passing the Ekhombe School, changing to a general north-easterly direction, terminating at its junction with District Road 1633.

## Umgwaqo Wangaphakathi u-1712: Umgwaqo Omkhulu u-90 - Umgwaqo Wesifunda u-1633 (DC28)

Usukela enhlanganweni yawo nomgwaqo omkhulu u-90 kanye nomgwaqo wesifunda u-1572, uqhubeke ubheke enyakatho phezu kuka Reserve No. 19 No. 15839, udlule isikhole Ekhombe, ujike ubheke enyakathompumalanga, uphele enhlanganweni yawo nomgwaqo wesifunda u-1633.

### Local Road 1714: Main Road 47-4 – KwaSengeni River (DC28)

From its junction with Main Road 47-2, proceeding in a general south-easterly direction over Vergelegen No. 6139, entering Lot 103B No. 10538, passing the Sinqobile School, over Reserve No. 11 No. 15831, terminating on the hill in-between the KwaSengeni and Sexiwa Rivers.

## Umgwaqo Wangaphakathi u-1714: Umgwaqo Omkhulu u-47-4 – Umfula uKwaSengeni (DC28)

Usukela enhlanganweni yawo nomgwaqo omkhulu u-47-4, uqhubeke ubheke eningizimu-mpumalanga phezu kwe Vergelegen No. 6139, ungene ku Lot 103B No. 10538, udlule isikole iSinqobile, phezu kuka Reserve No. 11 No. 15831, uphele entabeni ephakathi kwemifula iKwaSengeni neSexiwa.

### Local Road 1718: Main Road 494 – Local Road 1259 (DC28)

From its junction with Main Road 494 within Bhenjane, proceeding in a south-easterly direction over the Reserve No. 5 No. 15824, terminating at its junction with Local Road 1529.

# Umgwaqo Wangaphakathi u-1718: Umgwaqo Omkhulu u-494 – Umgwaqo Wangaphakathi u-1259 (DC28)

Usukela enhlanganweni yawo nomgwaqo Omkhulu u-494 phakathi kuBhenjane, uqhubeke ubheke eningizimu-ntshonalanga phezu kuka Reserve No. 5 No. 15824, uphele enhlanganweni yawo nomgwaqo wangaphakathi u-1259.

### Local Road 1722: Main Road 743 – Mhlatuze River (DC 28)

From its junction with Main Road 743 in the Vulindlela area, proceeding in a general north-easterly direction over Reserve No. 9 No. 15829, passing the University of Zululand and the Mangeza dam, terminating at Mhlatuze River.

#### Umgwaqo Wangaphakathi u-1722: Umgwaqo Omkhulu u-743 – Umfula uMhlatuze (DC28)

Usukela enhlanganweni yawo nomgwaqo omkhulu u-743 eVulindlela, uqhubeke ubheke enyakathompumalanga phezu kuka Reserve No. 9 No. 15829, udlule inyuvesi yase Zululand kanye nedamu iMangeza, uphele emfuleni uMhlatuze

## Local Road 1725: Local Road 616 (north) - Local Road 616 (south) (DC28)

From its junction with Local Road 616 (north) within Hlaza, proceeding in a south-westerly direction over Lot 297 Empangeni No. 10511, changing to a general north-easterly direction, over Reserve No. 5 No. 15824, passing the Cebekhulu School, terminating at its intersection with Local Roads 616 (south) and 2523 at the Mkhonto School.

# Umgwaqo Wangaphakathi u-1725: Umgwaqo wangaphakathi u-616 (nyakatho) – Umgwaqo wangaphakathi u-616 (ningizimu) (DC28)

Usukela enhlanganweni yawo nomgwaqo wangaphakathi u-616 (nyakatho) phakathi eHlaza, uqhubeke ubheke eningizimu-ntshonalanga phezu kuka Lot 297 Empangeni No. 10511, ujike ubheke enyakathompumalanga, phezu kuka Reserve No. 5 No. 15824, udlule izikole iCebekhulu, uphele enhlanganweni yawo nemigwaqo yangaphakathi u-616 kanye no- 2523 (ningizimu) eduze nesikole iMkhonto.

#### Local Road 1727: District Road 1560 - District Road 1581 (DC28)

From its junction with District Road 1560, proceeding in a general south-easterly direction over Reserve No. 7B No. 15827, crossing the Mtengu River, changing to a general easterly direction, passing through the Mtengu area, terminating at its junction with District Road 1581.

# Umgwaqo Wangaphakathi u-1727: Umgwaqo Wesifunda u-1560 – Umgwaqo Wangaphakathi u-1581 (DC28)

Usukela enhlanganweni yawo nomgwaqo wesifunda u-1560, uqhubeke ubheke eningizimu-mpumalanga phezu kuka Reserve No. 7B No. 15827, uwele umfula uMtengu, ujike ubheke mpumalanga, udlule indawo yase Mtengu, uphele enhlanganweni yawo nomgwaqo wesifunda u-1581.

## Local Road 1728: District Road 1840 - Reserve No. 16 (DC27)

From its junction with District Road 1840 near the Madeya School, proceeding in a general north-westerly direction over Reserve No. 16 No. 15836, running parallel to, but at a distance to the Nkwambane River, terminating on Reserve No. 16 No. 15836.

#### Umgwaqo Wangaphakathi u-1728: Umgwaqo Wesifunda u-1840 - Reserve No. 16 (DC27)

Usukela enhlanganweni yawo nomgwaqo wesifunda u-1840 eduze nesikole iMadeya, uqhubeke ubheke enyakatho-ntshonalanga phezu kuka Reserve No. 16 No. 15836, uhambe ngokulingana bude buduze nomfula iNkwambane, uphele ku Reserve No. 16 No. 15836.

#### Local Road 1730: Local Road 2001 - Reserve No. 3 (DC27)

From its junction with Local Road 2001, proceeding in a north-easterly direction over Reserve No. 3 No. 15822, passing the Ekwethembeni School, changing to a general to a south-westerly direction, terminating on Reserve No. 3 No. 15822.

## Umgwaqo Wangaphakathi u-1730: Umgwaqo Wangaphakathi u-2001 – Reserve No. 3 (DC27)

Usukela enhlanganweni yawo nomgwaqo wangaphakati u-2001, uqhubeke ubheke enyakatho-mpumalanga phezu kuka Reserve No. 3 No. 15822, udlule isikole Ekwethembeni, ujike ubheke eningizimu-ntshonalanga, uphele ku Reserve No. 3 No. 15822.

#### Local Road 1736: National Road 22 (south) - National Road 22 (north) (DC27)

From its junction with National Road 22 (south) near Manqoba, proceeding in a general northerly direction over Reserve No. 1 No. 7638, passing through the Mnqobokazi area, passing the Mnqobokazi School, terminating at its junction with National Road 22 (north) near the Mpembe wetland area.

## Umgwaqo Wangaphakathi u-1736: Umgwaqo KaZwelonke u-22 (ningizimu) – Umgwaqo kaZwelonke u-22 (nyakatho) (DC27)

Usukela enhlanganweni yawo nomgwaqo kaZwelonke u-22 (ningizimu) eduze nase-Manqoba, uqhubeke ubheke enyakatho phezu kuka Reserve No. 1 No. 7638, unqamule eMnqobokazi, udlule isikole iMnqobokazi, uphele enhlanganweni yawo nomgwaqo kazwelonke u-22 (nyakatho) eduze nendawo yase Mpembe enamanzi.

### Local Road 1744: District Road 857 - Local Road 600 (DC27)

From its junction with District Road 857, proceeding in a general south-westerly direction over Reserve No. 3 No. 15822, passing the Esiyembeni Clinic, changing to a general north-westerly direction at the vicinity of the Mfolozi River, then changing to a general north-easterly direction, terminating at its junction with Local Road 600 near the Nkonyane School.

## Umgwaqo Wangaphakathi u-1744: Umgwaqo Wesifunda u-857–Umgwaqo Wangaphakathi u-600 (DC27)

Usukela enhlanganweni yawo nomgwaqo wesifunda u-857, uqhubeke ubheke eningizimu-ntshonalanga phezu kwase Reserve No. 3 No.15822, udlule umtholampilo Esiyembeni, ujike ubheke enyakatho-ntshonalanga bude buduze nomfula uMfolozi, ujike ubheke enyakatho-mpumalanga, uphele enhlanganweni yawo nomgwaqo wangaphakathi u-600 eduze nesikole iNkonyane.

#### Local Road 1748: District Road 1548 - District Road 1562 (DC 28)

From its junction with District Road 1548 at the Entenjane School, proceeding in a general north-westerly direction over Reserve No. 17 No. 15837, crossing the Mlalazi River, changing to a general north-easterly direction, running parallel to the Mtilombo River and passing through the Mtilombo area, terminating at its junction with District Road 1562.

# Umgwaqo Wangaphakathi u-1748: Umgwaqo Wesifunda u-1548 – Umgwaqo Wesifunda u-1562 (DC 28)

Usukela enhlanganweni yawo nomgwaqo wesifunda u-1548 esikoleni Entenjane, uqhubeke ubheke enyakatho-ntshonalanga phezu kuka Reserve No. 17 No. 15837, uwele umfula uMlalazi, ujike ubheke enyakatho-mpumalanga, uhambe ngokulingana nomfula uMtilombo kanye nendawo yase Mtilombo, uphele enhlanganweni yawo nomgwaqo wesifunda u-1562.

#### Local Road 1749: Gezinsila – Mlalazi River (DC28)

From its junction with a street on the northern boundary of Gezinsila at the Eshowe M1 and M2 Clinic, proceeding in a general northerly direction over Reserve No. 17 No. 15837, passing the Eshowe M1 Clinic, crossing over Erf 10000 Eshowe and Gebersruh No. 11603, Re-entering Reserve No. 17 No. 15837, passing the Trig. Beacon No. 132, terminating near the Mlalazi River.

#### Umgwaqo Wangaphakathi u-1749: Gezinsila – Umfula uMlalazi (DC28)

Usukela enhlanganweni yawo nomgwaqo emngceleni ongasenyakatho yakwa kwaGezinsila, emitholampilo Eshowe M1 kanye no M2, uqhubeke ubheke enyakatho-ntshonalanga phezu kuka Reserve No. 17 No. 15837, udlule umtholampilo Eshowe M1, unqamule phezu kuka Erf 10000 Eshowe kanye naku Gebersruh No. 11603, uphinde ungene ku Reserve No. 17 No. 15837, ujike ubheke eningizimu, udlule isikhonkwane No. 132, uphele bude buduze nomfula uMlalazi.

## Local Road 1750: Local Road 1330 - Mhlatuze River (DC28)

From its junction with Local Road 1330, proceeding in a general north-westerly direction over Reserve No. 17 No. 15837, passing the Trig Beacon No. 64, running along the common boundary between Reserve No. 17 No. 15837 and Nkwalini Settlement No. 12785, changing to a general north-easterly then north-westerly

direction, terminating on the common boundary between Reserve No. 17 No. 15837 and Nkwalini Settlement No. 12785 near the Mhlatuze River.

## Umgwaqo Wangaphakathi u-1750: Umgwaqo Wangaphakathi u-1330 – uMfula uMhlatuze (DC28)

Usukela enhlanganweni yawo nomgwaqo wangaphakathi u-1330, uqhubeke ubheke enyakatho-ntshonalanga phezu kuka Reserve No. 17 No. 15837, udlule isikhonkwane No. 64, uhambe phezu komngcele ophakathi kuka Reserve No. 17 No. 15837 kanye nase Nkwalini Settlement No. 12785, ujike ubheke enyakatho-mpumalanga uphinde ubheke enyakatho-ntshonalanga, uphele emngceleni ohlukanisa uReserve No. 17 No. 15837 kanye Nkwalini Settlement No. 12785 eduze nomfula uMhlatuze.

## Local Road 1753: District Road 371 – Local Road 1515 (DC22)

From its junction with District Road 371, proceeding in a general north-easterly direction over Winterhoek No. 986, passing the Rocky Drift School, entering Erskine No. 2200, crossing the uMhlambe River, terminating at its junction with Local Road 1515 near the Eyethu School.

## Umgwaqo Wangaphakathi u-1753: Umgwaqo Wesifunda u-371 – Umgwaqo Wangaphakathi u-1515 (DC22)

Usukela enhlanganweni yawo nomgwaqo wesifunda u-371, uqhubeke ubheke enyakathi-mpumalanga phezu kwase Winterhoek No. 986, udlule isikole Rocky Drift, ungene ku-Erskine No. 2200, uwele umfula uMhlambe, uphele enhlanganweni yawo nomgwaqo wangaphakathi u-1515 eduze nesikole i-Eyethu.

## Local Road 1754: District Road 363 - Lot S 5J (DC 22)

From its junction with District Road 363, proceeding in a general north-easterly direction over Lot S 4 No. 5059, entering Lot S 5E No. 5237, Lot S 5F No. 5236, Lot S 5G No. 5235 and Lot S 5H No. 5234, terminating on Lot S 5J No. 5320 in the vicinity of the Mkhomazi River.

## Umgwaqo Wangaphakathi u-1754: Umgwaqo Wesifunda u-363 - Lot S 5J (DC22)

Usukela enhlanganweni yawo nomgwaqo wesifunda u-363, uqhubeke ubheke enyakatho-mpumalanga phezu kwase Lot S 4 No. 5059, ungene ku-Lot S 5E No. 5237, Lot S 5F No. 5236, Lot S 5G No. 5235 kanye no-Lot S 5H No. 5234, uphele ku-Lot S 5J No. 5320 bude buduze nomfula eMkhomazi.

### Local Road 1926: District Road 661 – District Road 2052 (DC 22)

From its junction with District Road 661, proceeding in a general south-easterly direction over Gcumisa No. 16545, terminating at its junction with District Road 2052.

## Umgwaqo Wangaphakathi u-1926: Umgwaqo Wesifunda u-661 – Umgwaqo Wesifunda u-2052 (DC 22)

Usukela enhlanganweni yawo nomgwaqo wesifunda u-661, uqhubeke ubheke eningizimu-mpumalanga phezu kwase Gcumisa No. 16545, uphele enhlanganweni yawo nomgwaqo wesifunda u-2052.

#### Local Road 1934: Main Road 7-2 (east) – Main Road 7-2 (west) (DC 22)

From its junction with Main Road 7-2 (east), proceeding in a general south-westerly direction over Zwaartkop Location No. 4669, passing the Buzulwezi School, terminating at its junction with Main Road 7-2 (west).

# Umgwaqo Wangaphakathi u-1934: Umgwaqo Omkhulu u-7-2 (mpumalanga) – Umgwaqo Omkhulu u-7-2 (ntshonalanga) (DC22)

Usukela enhlanganweni yawo nomgwaqo omkhulu u-7-2 (mpumalanga), uqhubeke ubheke eningizimuntshonalanga phezu kwase Zwaartkop Location No. 4669, udlule isikole iBuzulwezi, uphele enhlanganweni yawo nomgwaqo omkhulu u-7-2 (ntshonalanga).

## Local Road 1935: Main Road 402 – Local Road 809 (DC 22)

From its junction with Main Road 402, proceeding in a general north-easterly direction over Zwaartkop Location No. 4669, passing through the Maswazini area, terminating at its junction with Local Road 809.

# Umgwaqo Wangaphakathi u-1935: Umgwaqo Omkhulu u-402 – Umgwaqo Wangaphakathi u-809 (DC22)

Usukela enhlanganweni yawo nomgwaqo omkhulu u-402, uqhubeke ubheke enyakatho-mpumalanga phezu kwase Zwaartkop Location No. 4669, udlule eMaswazini, uphele enhlanganweni yawo nomgwaqo wangaphakathi u-809.

#### Local Road 1936: Main Road 7-2 - Local Road 763 (DC 22)

From its junction with Main Road 7-2 in the vicinity of Kwamncane, proceeding in a general westerly direction over Zwaartkop Location No. 4669, terminating at its junction with Local Road 763 in the vicinity of Kokwane.

# Umgwaqo Wangaphakathi u-1936: Umgwaqo Omkhulu u-7-2 – Umgwaqo Wangaphakathi u-763 (DC22)

Usukela enhlanganweni yawo nomgwaqo omkhulu u-7-2 Kwamncane, uqhubeke ubheke ntshonalanga phezu kwase Zwaartkop Location No. 4669, uphele enhlanganweni yawo nomgwaqo wangaphakathi u-763 kwaKokwane.

#### Local Road 1940: Main Road 7-2 – Local Road 763 (DC 22)

From its junction with Main Road 7-2, proceeding in a general north-easterly then north-westerly direction over Zwaartkop Location No. 4669, passing through the Kokwane area, terminating at its junction with Local Road 763.

## Umgwaqo Wangaphakathi u-1940: Umgwaqo Omkhulu u-7-2 – Umgwaqo Wangaphakathi u-763 (DC22)

Usukela enhlanganweni yawo nomgwaqo omkhulu u-7-2, uqhubeke ubheke enyakatho-mpumalanga uphinde ubheke enyakatho-ntshonalanga phezu kwase Zwaartkop Location No. 4669, udlule kwaKokwane, uphele enhlanganweni yawo nomgwaqo wangaphakathi u-763.

#### Local Road 1948: Local Road 1934 – KwaMbatha (DC 22)

From its junction with Local Road 1934 at the Buzulwezi School, proceeding in a general south-westerly direction over Zwaartkop Location No. 4669, terminating within the Enhashini area.

#### Umgwaqo Wangaphakathi u-1948: Umgwaqo Wangaphakathi u-1934 - KwaMbatha (DC22)

Usukela enhlanganweni yawo nomgwaqo wangaphakathi u-1934 esikolweni kwaBuzulwezi, uqhubeke ubheke eningizimu-ntshonalanga phezu kwase Zwaartkop Location No. 4669, uphele maphakathi endaweni yase Enhashini.

## Local Road 1969: Main Road 752 (On-Line) – Nocomboshe (DC24)

From its junction with Main Road 752 (On-Line) near the Mbusweni School, proceeding in a general southeasterly direction over the Klip River Location No. 4665, passing through the Ncomboshe area, changing to a general south-westerly direction, terminating at a point that is north-west of the Buffalo River.

#### Umgwaqo Wangaphakathi u-1969: Umgwaqo Omkhulu ohlongozwayo u-752 – Nocomboshe (DC24)

Usukela enhlanganweni yawo nomgwaqo omkhulu ohlongozwayo u-752, eduze nesikole eMbusweni, uqhubeke ubheke eningizimu-mpumalanga, phezu kwase kwaseKlip River Location No. 4665, unqamule eNcomboshe, ujike ubheke eningizimu-ntshonalanga, uphele ngasenyakatho-ntshonalanga yomfula iBaffalo.

#### Local Road 2054: Hlambanyathi – Nondumiso School (DC27)

From its junction with Main Road 735 (north) near Hlambanyathi, proceeding in a general westerly direction over Reserve No. 12 No. 15832, changing to a general southerly and south-easterly direction, terminating at its junction with Main Road 735 (south), near the Nondumiso School.

## Umgwaqo Wangaphakathi u-2054: Hlambanyathi – Isikole KwaNondumiso (DC27)

Usukela enhlanganweni yawo nomgwaqo omkhulu u-735 (enyakatho) eduze nase Hlambanyathi , uqhubeke ubheke entshonalanga phezu kwase Reserve No. 12 No. 15832, ujike ubheke eningizimu naseningizimumpumalanga, uphele enhlanganweni yawo nomgwaqo omkhulu u-735 (ningizimu), eduze nesikole kwaNondumiso.

### Local Road 2056: Main Road 278 – Local Road 1925 (DC 22)

From its junction with Main Road 278, proceeding in a general westerly direction over Umvoti Slopes No. 2239, terminating at its junction with Local Road 1925.

## Umgwaqo Wangaphakathi u-2056: Umgwaqo Omkhulu u-278 – Umgwaqo Wangaphakathi u-1925 (DC 22)

Usukela enhlanganweni yawo nomgwaqo omkhulu u-278, uqhubeke ubheke entshonalanga phezu kwase Umvoti Slopes No. 2239, uphele enhlanganweni yawo nomgwaqo wangaphakathi u-1925.

## Local Road 2072: District Road 1122 – District Road 1140 (DC 22)

From its junction with District Road 1122, proceeding in a general south-easterly direction over Zwaartkop Location No. 4669, passing through the Mafakathini area and passing the Khobongwane School, terminating at its junction with District Road 1140.

# Umgwaqo Wangaphakathi u-2072: Umgwaqo Wesifunda u-1122 – Umgwaqo Wesifunda u-1140 (DC22)

Usukela enhlanganweni yawo nomgwaqo wesifunda u-1122, uqhubeke ubheke eningizimu-mpumalanga phezu kwase Zwaartkop Location No. 4669, udlule eMafakathini, udlule isikole iKhobongwane, uphele enhlanganweni yawo nomgwaqo wesifunda u-1140.

#### Local Road 2073: District Road 2065 – Zwaartkop Location No. 4669 (DC 22)

From its junction with District Road 2065 at the Kwamsinga School, proceeding in a general south-westerly direction over Zwaartkop Location No. 4669, changing to general north-westerly direction, terminating on Zwaartkop Location No. 4669.

# Umgwaqo Wangaphakathi u-2073: Umgwaqo Wesifunda u-2065 – Zwaartkop Location No. 4669 (DC22)

Usukela enhlanganweni yawo nomgwaqo wesifunda u-2065 esikolweni iKwamsinga, uqhubeke ubheke eningizimu-ntshonalanga phezu kwase Zwaartkop Native Location No. 4669, ujike ubheke enyakathontshonalanga, uphele kuZwaartkop Location No. 4669.

## Local Road 2077: Local Road 2102 (south) – Local Road 2102 (north) (DC 22)

From its junction with Local Road 2102 (south), proceeding in a general north-westerly direction over Zwaartkop Location No. 4669, passing through the KwaMntoqotho area, changing to general north-easterly direction, terminating at its junction with Local Road 2102 (north).

# Umgwaqo Wangaphakathi u-2077: Umgwaqo Wangaphakathi u-2102 (eningizimu) – Umgwaqo Wangaphakathi u-2102 (enyakatho) (DC22)

Usukela enhlanganweni yawo nomgwaqo wangaphakathi u-2102 (eningizimu), uqhubeke ubheke enyakathontshonalanga phezu kwase Zwaartkop Location No. 4669, udlule endaweni yaKwaMntoqotho, ujike ubheke enyakatho-mpumalanga, uphele enhlanganweni yawo nomgwaqo wangaphakathi u-2102 (enyakatho).

## Local Road 2096: Main Road 399 – Local Road 791 (DC 22)

From its junction with Main Road 399, proceeding in a general southerly direction over Zwaartkop Location No. 4669, passing the Mbanjwa School and passing through the KwaMntoqotho area, changing to general north-easterly direction near the Henley Dam, terminating at its junction with Local Road 791.

# Umgwaqo Wangaphakathi u-2096: Umgwaqo Omkhulu u-399 – Umgwaqo Wangaphakathi u-791 (DC22)

Usukela enhlanganweni yawo nomgwaqo omkhulu u-399, uqhubeke ubheke eningizimu phezu kwase Zwaartkop Location No. 4669, udlule isikole iMbanjwa, udlule edwaweni yaKwaMntoqotho, ujike ubheke enyakatho-mpumalanga eduze ne-damu iHenley, uphele enhlanganweni yawo nomgwaqo wangaphakathi u-791.

## Local Road 2100: Main Road 566 – Table Mountain (DC 22)

From its junction with Main Road 566 near the Msunduzi River at Mdaphuma, proceeding in a general northeasterly direction over Manyavu No. 16547, terminating at the southern foothills of Table Mountain.

## Umgwaqo Wangaphakathi: u-2100: Umgwaqo Omkhulu u-566 - Table Mountain (DC 22)

Usukela enhlanganweni yawo nomgwaqo omkhulu u-566 eduze komfula Umsunduzi eMdaphuma, uqhubeke ubheke enyakatho-mpumalanga phezu kwaseManyavu No. 16547, uphele ngase ningizimu yezintatshana ezingasohlangothini lwentaba enkulu iTable Mountain.

#### Local Road 2103: District Road 188 – Mkomazi River (DC 22)

From its junction with District Road 188 on the northern boundary of Proces Kraal No. 1059 at the Trig Beacon No. 417, proceeding in a general south-westerly direction over Proces Kraal No. 1059, passing the Sapekoe School and Pateni Estates, entering Greenhill No. 2215, terminating near the Mkomazi River.

#### Umgwaqo Wangaphakathi u-2103: Umgwaqo Wesifunda u-188 - Umfula uMkomazi (DC22)

Usukela enhlanganweni yawo nomgwaqo wesifunda u-188 emngceleni kaProces Kraal No. 1059 ngase nyakatho esikhonkwaneni No. 417, uqhubeke ubheke eningizimu-ntshonalanga phezu kuka Proces Kraal No. 1059, udlule isikole iSapekoe kanye nase Pateni Estates, ungene kuGreenhill No. 2215, uphele eduze nomfula uMkomazi.

#### Local Road 2308: Local Road 502 – Zwaartkop Location No. 4669 (DC 22)

From its junction with Local Road 502 at the Nhlambamasoka River, proceeding in a general easterly direction over Zwaartkop Location No. 4669, terminating near a tributary of the Nhlambamasoka River.

# Umgwaqo Wangaphakathi u-2308: Umgwaqo Wangaphakathi u-502 – Zwaartkop Location No. 4669 (DC22)

Usukela enhlanganweni yawo nomgwaqo wangaphakathi u-502 emfuleni iNhlambamasoka, uqhubeke ubheke empumalanga phezu kwase Zwaartkop Location No. 4669, uphele eduze nomfudlana ongenela kumfula iNhlambamasoka.

### Local Road 2309: District Road 1137 (north) - District Road 1137 (south) (DC 22)

From its junction with District Road 1137 (north) within the KwaMbanjwa area, proceeding in a general south-easterly direction over Zwaartkop Location No. 4669, changing to general southerly then south-westerly direction, terminating at its junction with District Road 1137 (south) near the Siyanda School.

## Umgwaqo Wangaphakathi u-2309: Umgwaqo Wesifunda u-1137 (nyakatho) – Umgwaqo Wesifunda u-1137 (ningizimu) (DC22)

Usukela enhlanganweni yawo nomgwaqo wesifunda u-1137 (nyakatho) endaweni yaKwaMbanjwa, uqhubeke ubheke eningizimu-mpumalanga phezu kwase Zwaartkop Location No. 4669, ujike ubheke eningizimu uphinde ubheke eningizimu-ntshonalanga, uphele enhlanganweni yawo nomgwaqo wesifunda u-1137 (ningizimu) eduze nesikole iSiyanda.

### Local Road 2328: District Road 1130 – Local Road 808 (DC 22)

From its junction with District Road 1130, within the KwaMntoqotho area, proceeding in a general easterly direction over Zwaartkop Location No. 4669, terminating at its junction with Local Road 808.

# Umgwaqo Wangaphakathi u-2328: Umgwaqo Wesifunda u-1130 – Umgwaqo Wangaphakathi u-808 (DC22)

Usukela enhlanganweni yawo nomgwaqo wesifunda u-1130, endaweni yaKwaMntoqotho, uqhubeke ubheke empumalanga phezu kwase Zwaartkop Location No. 4669, uphele enhlanganweni yawo nomgwaqo wangaphakathi u-808.

#### Local Road 2329: Local Road 808 – Zwaartkop Location No. 4669 (DC 22)

From its junction with Local Road 808, within the KwaMntoqotho area, proceeding in a general northeasterly direction over Zwaartkop Location No. 4669, terminating on Zwaartkop Location No. 4669

## Umgwaqo Wangaphakathi u-2329: Umgwaqo Wangaphakathi u-808 – Zwaartkop Location No. 4669 (DC22)

Usukela enhlanganweni yawo nomgwaqo wangaphakathi u-808 endaweni yaKwaMntoqotho, uqhubeke ubheke enyakatho-mpumalanga phezu kwase Zwaartkop Location No. 4669, uphele Zwaartkop Location No. 4669.

#### Local Road 2351: District Road 1124 – District Road 1141 (DC 22)

From its junction with District Road 1124, proceeding in a general south-westerly direction over Zwaartkop Location No. 4669, passing through the Songonzima area and running parallel to District Road 1141, terminating on District Road 1141

# Umgwaqo Wangaphakathi u-2351: Umgwaqo Wesifunda u-1124 – Umgwaqo Wesifunda u-1141 (DC22)

Usukela enhlanganweni yawo nomgwaqo wesifunda u-1124, uqhubeke ubheke eningizimu-ntshonalanga phezu kwase Zwaartkop Location No. 4669, udlule kwaSongonzima, uhambe ngokulingana nomgwaqo wesifunda u-1141, uphele kuMgwaqo Wesifunda u-1141.

### Local Road 2378: District Road 2042– Mpushini River (DC 28)

From its junction with District Road 2042 near the southern boundary of Lot 89 Amatikulu No. 10867, proceeding in a general south-westerly direction over Reserve No. 21 No. 15841, crossing the Tributaries to the Mpushini River, changing to a general south-easterly direction, terminating in the vicinity of the Mpushini River.

## Umgwaqo Wangaphakathi u-2378: Umgwaqo Wesifunda u-2042 – Umfula iMpushini (DC28)

Usukela enhlanganweni yawo nomgwaqo wesifunda u-2042 eduze nomngcele ongase ningizimu ka Lot 89 Amatikulu No. 10867, uqhubeke ubheke eningizimu-ntshonalanga phezu kuka Reserve No. 21 No. 15841, uwele imifudlana engenela emfuleni Omkhulu iMpushini, ujike ubheke eningizimu-mpumalanga, uphele bude buduze nomfula iMpushini.

#### Local Road 2390: Local Road 459 – Senzokwethu School (DC23)

From its junction with Local Road 459 (south), proceeding in a north-westerly direction over Upper Tugela No. 4794, changing to a general north-easterly direction around the Siqalabeni Mountain, terminating at its junction with Local Road 459 (north) near the Senzokwethu School.

### Umgwaqo wangaphakathi u-2390: Umgwaqo wangaphakathi u-459 – Isikole iSenzokwethu (DC23)

Usukela enhlanganweni yawo nomgwaqo wangaphakathi u-459 (eningizimu), uqhubeke ubheke enyakathontshonalanga phezu kwase Upper Tugela No. 4794, ujike ubheke enyakatho-mpumalanga nasentabeni iSiqalabeni, uphele enhlanganweni yawo nomgwaqo wangaphakathi u-459 (enyakatho) eduze nesikole iSenzokwethu.

## Local Road 2401: Main Road 7-2 (north) – Main Road 7-2 (south) (DC 22)

From its junction with Main Road 7-2 (north) near the Emzamweni School, proceeding in a general northwesterly direction over Zwaartkop Location No. 4669, changing to a general southerly direction near the KwaDlozi Station, running parallel to the railway line as well as the Msunduze River, terminating at its junction with Main Road 7-2 (south) near the Dlokwakhe School.

# Umgwaqo Wangaphakathi u-2401: Umgwaqo Omkhulu u-7-2 (nyakatho) – Umgwaqo Omkhulu u-7-2 (ningizimu) (DC22)

Usukela enhlanganweni yawo nomgwaqo omkhulu u-7-2 (nyakatho) eduze nesikole Emzamweni, uqhubeke ubheke enyakatho-ntshonalanga phezu kwase Zwaartkop Location No. 4669, ujike ubheke eningizimu eduze nesiteshi KwaDlozi, uhambe ngokulingana noJantshi wesitimela kanye nomfula uMsunduzi, uphele enhlanganweni yawo nomgwaqo omkhulu u-7-2 (ningizimu) eduze nesikole kwaDlokwakhe.

## Local Road 2402: District Road 508 - Naneni River (DC 22)

From its junction with District Road 508, proceeding in a general north-easterly direction over Stanger Hoek No. 1029, passing the Hlanzeni School, crossing the Naneni River, terminating at the community near the Naneni River.

## Umgwaqo Wangaphakathi u-2402: Umgwaqo Wesifunda u-508 – Umfula iNaneni (DC22)

Usukela enhlanganweni yawo nomgwaqo wesifunda u-508, uqhubeke ubheke enyakatho-mpumalanga phezu kwase Stanger Hoek No. 1029, udlule isikole iHlanzeni, uwele umfula iNaneni, uphele endaweni yomphakathi eduze nomfula iNaneni.

#### Local Road 2427: Main Road 178 (east) - Main Road 178 (west) (DC 22)

From its junction with Main Road 178 (east) at Thendele, proceeding in an easterly then south-westerly direction over Lot 5 No. 3279, entering Itendele No. 3508, changing to north-westerly direction, re-entering Lot 5 No. 3279, terminating at its junction with Main Road 178 (west).

## Umgwaqo Wangaphakathi u-2427: Umgwaqo Omkhulu u-178 (mpumalanga) – Umgwaqo Omkhulu u-178 (ntshonalanga) (DC22)

Usukela enhlanganweni yawo nomgwaqo omkhulu u-178 (Mpumalanga) eThendele, uqhubeke ubheke empumalanga uphinde ubheke eningizimu-ntshonalanga phezu kwase Lot 5 No. 3279, ungene ku-Itendele No. 3508, ujike ubheke enyakatho-ntshonalanga, ungene futhi ku-Lot 5 No. 3279, uphele enhlanganweni yawo nomgwaqo omkhulu u-178 (ntshonalanga).

### Local Road 2452: District Road 711 – District Road 1629 (DC 29)

From its junction with District Road 711, proceeding in a general north-westerly direction over Waterfall No. 1205, passing the Trig. Beacon No. 195, changing to a general south-westerly direction, passing the Waterfall School, entering the Umvoti Location No. 4667, passing the Trig. Beacon No. 188, entering the Isidumbeni Mission Reserve No. 8316, terminating at its junction with District Road 1629.

## Umgwaqo Wangaphakathi u-2452: Umgwaqo Wesifunda u-711 – Umgwaqo Wesifunda u-1629 (DC29)

Usukela enhlanganweni yawo nomgwaqo wesifunda u-711, uqhubeke ubheke enyakatho-ntshonalanga phezu kwase Waterfall No. 1205, udlule isikhonkwane No. 195, ujike ubheke eningizimu-ntshonalanga, udlule isikole i-Waterfall, ungene e-Umvoti Location No. 4667, udlule isikhonkwane No. 188, ungene e-Isidumbeni Mission Reserve No. 8316, uphele enhlanganweni yawo nomgwaqo wesifunda u-1629.

#### Local Road 2480: District Road 1524 – Local Road 660 (DC 22)

From its junction with District Road 1524, proceeding in a general south-westerly direction over Umvoti Location No. 4667, passing the Nondenisa School, terminating at its junction with Local Road 660.

## Umgwaqo Wangaphakathi u-2480: Umgwaqo Wesifunda u-1524 – Umgwaqo Wangaphakathi u-660 (DC22)

Usukela enhlanganweni yawo nomgwaqo wesifunda u-1524, uqhubeke ubheke eningizimu-ntshonalanga phezu kwase Umvoti Location No. 4667, udlule isikole iNondenisa, uphele enhlanganweni yawo nomgwaqo wangaphakathi u-660.

## Local Road 2481: Main Road 390 – Mpophomeni (DC 22)

From its junction with Main Road 390, proceeding in a general south-easterly then northerly direction over Lot 50 No. 2589, entering Riet Vallei No.1043, terminating at the Mpophomeni Township boundary.

### Umgwaqo Wangaphakathi u-2481: Umgwaqo Omkhulu u-390 - Mpophomeni (DC22)

Usukela enhlanganweni yawo nomgwaqo omkhulu u-390, uqhubeke ubheke eningizimu-mpumalanga uphinde ubheke enyakatho phezu kwase Lot 50 No. 2589, ungene eRiet Vallei No. 1043, uphele emngceleni welokishi lase-Mpophomeni.

#### Local Road 2484: District Road 2153 - Community Gardens (DC 22)

From its junction with District Road 2153 near the Bhekuximba School, proceeding in a general southeasterly direction over Zwaartkop Location No. 4669, terminating near the community gardens.

#### Umgwaqo Wangaphakathi u-2484: Umgwaqo Wesifunda u-2153 - Ezinsimini zomphakathi (DC22)

Usukela enhlanganweni yawo nomgwaqo wesifunda u-2153 eduze nesikole Bhekuximba, uqhubeke ubheke eningizimu-mpumalanga phezu kwase Zwaartkop Location No. 4669, uphele eduze nasezinsimini zomphakathi.

#### Local Road 2487: Local Road 808 - Local Road 2102 (DC 22)

From its junction with Local Road 808, proceeding in a general south-westerly direction over Zwaartkop Location No. 4669 within the KwaMntoqotho area, terminating at its junction with Local Road 2102.

# Umgwaqo Wangaphakathi u-2487: Umgwaqo Wangaphakathi u-808 – Umgwaqo Wangaphakathi u-2102 (DC22)

Usukela enhlanganweni yawo nomgwaqo wangaphakathi u-808, uqhubeke ubheke eningizimu-ntshonalanga phezu kwase Zwaartkop Location No. 4669 endaweni yaKwaMntoqotho, uphele enhlanganweni yawo nomgwaqo wangaphakathi u-2102.

### Local Road 2507: Local Road 2506 - Umvoti Location No. 4667 (DC24)

From its junction with Local Road 2506 at the common boundary of the Umvoti Slopes No. 2239 and the Umvoti Location No. 4667, proceeding in an easterly direction over the Umvoti Location No. 4667, passing the Makhosonke School, changing to a general north-easterly direction, terminating on the Umvoti Location No. 4667.

## Umgwaqo Wangaphakathi u-2507: Umgwaqo Wangaphakathi u-2506 – Umvoti Location No. 4667 (DC24)

Usukela enhlanganweni yawo nomgwaqo wangaphakathi u-2506 kumngcele wase-Umvoti Slopes No. 2239 kanye nase-Umvoti Location No. 4667, uqhubeke ubheke empumalanga phezu kwase-Umvoti Location No.

4667, udlule isikole iMakhosonke, ujike ubheke enyakatho-mpumalanga, uphele e-Umvoti Location No. 4667.

#### Local Road 2510: District Road 280 - Goede Geloof (DC25)

From its junction with District Road 280, proceeding in a general south-easterly direction, over Cronje's Flat No. 7506 and Gedult No. 17854, along the common boundary of Groenehoek No. 16784, Gerts Kloof No. 8535 and Strijbank No. 8449, over Strijbank No. 8449 and Goede Kloof No. 8703, terminating at the eastern boundary of Portion 1 of Goede Kloof No. 8703.

## Umgwaqo wangaphakathi u-2510: Umgwaqo wesifunda u-280 - Goede Geloof

Usukela enhlanganweni yawo nomgwaqo wesifunda u-280, ubheke eningizimu-mpumalanga, phezu kwe Cronje's Flat No. 7506 neGedult No. 17854, kumngcele ophakathi kweGroenehoek No. 16784, Gerts Kloof No. 8535 neStrijbank No. 8449, phezu kweStrijbank No. 8449 ne Goede Kloof No. 8703, uphele emngceleni osempumalanga ye Portion 1 of Goede Kloof No. 8703.

## Local Road 2550: National Road 2-21 – District Road 860 (DC 21)

From its junction with National Road 2-21 near the Trig. Beacon No. 292, proceeding in a general northeasterly direction over The Ridge No. 15388, Moguntia No. 2 No. 7020, Long Valley No. 14678, Nortons Loop No. 3834, Alfred Location No. 8 No. 15848, over Nortons Loop No. 3834 again, crossing the Mzimkhulwana River, over Stocklands B No. 14218 and Stocklands A No. 6874, entering another Stocklands B No. 14218, passing the Mgudlwa School, entering Highlands No. 3 No. 10803, terminating at its junction with District Road 860 near the Sineke School.

# Umgwaqo Wangaphakathi u-2550: Umgwaqo kaZwelonke u-2-21 – Umgwaqo Wesifunda u-860 (DC21)

Usukela enhlanganweni yawo nomgwaqo kazwelonke u-2-21 eduze kwesikhonkwane No. 292, uqhubeke ubheke enyakatho-mpumalanga phezu kwase b The Ridge No. 15388, Moguntia No. 7020, Long Valley No. 14678, Nortons Loop No. 3834, Alfred Location No. 15848, ubuyele eNortons Loop No. 3834, uwele umfula uMzimkhulwana phezu kwase Stocklands B No. 15848 kanye nase Stocklands A No. 6874, uphinde ungene e-Stocklands B No. 14218, udlule isikole uMgudlwa, ungene e-Highlands No. 10803, uphele enhlanganweni yawo nomgwaqo wesifunda u-860 eduze kwesikole iSineke.

## Local Road 2591: Main Road 52 Section 23 - KwaMbuzi Hill (DC26)

From its junction with Main Road 52-3 near the KwaKhangela School, proceeding in a general south-easterly direction over the Reserve No. 12 No. 15832, crossing the Maduma River, changing to a general north-easterly direction, terminating at the reservoir near the KwaMbuzi hill.

# Umgwaqo Wangaphakathi u-2591: Umgwaqo Omkhulu u-52 isigaba sama-23 – Intaba KwaMbuzi (DC26)

Usukela enhlanganweni yawo nomgwaqo omkhulu u-52 isigaba sama-23 eduze nesikole KwaKhangela, uqhubeke ubheke eningizumu-mpumalanga phezu kwase Reserve No. 12 No. 15832, uwele umfula uMaduna, ujike ubheke ngase nyakatho-mpumalanga, uphele ethangini eliyichibi eduze nentaba KwaMbuzi.

### Local Road 2662: District Road 798 – Burford (DC23)

From its junction with District Road 798 within Burford, proceeding in a general north-easterly direction, over Burford No. 2946, passing the Burford School, terminating on Burford No. 2946.

## Umgwaqo Wangaphakathi u-2662: Umgwaqo Wesifunda u-798 – Burford (DC23)

Usukela enhlanganweni noMgwaqo Wesifunda u-798, uqhubeke ubheke enyakatho-mpumalanga, phezu kweBurford No. 2946, udlule isikole iBurford, uphele eBurford No. 2946.

## Local Road 2785: Main Road 12 Section 3 – Vaalkrantz (DC23)

From its junction with Main Road 12-3 at the common boundary of Mtontwane No. 14855 and Ntanyane No. 14854, proceeding in a general north-easterly direction over Ntanyane No. 14854, passing the Mvubu State Aided School, changing to a general north-westerly direction, terminating at the boundary of Vaalkrantz No. 831.

## Umgwaqo wangaphakathi u-2785: Umgwaqo Omkhulu u-12 Isigaba 3 – Vaalkrantz (DC23)

Usukela enhlanganweni yawonoMgwaqo Omkhulu u-12-3 emngceleni ophakathi kweMtontwane No. 14855 neNtanyane No. 14854, uqhubeke ubheke enyakatho-mpumalanga phezu kweNtanyane No. 14854, isikole iMvubu State Aided, ujike ubheke enyakatho-ntshonalanga, uphele kumngcele weVaalkrantz No. 831.

The Department of Transport requests comment on the declaration or de-declaration of the above roads within 21 days, failing which it will assume that there are none, and the declaration or de-declaration of the above roads would then be valid.

Comments marked for attention: Acting Senior Manager: Engineering Services, Mr Robert Lindsay, should be forwarded to:

Postal Address: The Department of Transport, Private Bag X 9043, Pietermaritzburg, 3200 Fax : 033-355 8695

E-mail: robert.lindsay@kzntransport.gov.za

UMnyango wezokuThutha ucela abanezethulo ngezinhloso zokumemezela noma zokungamemezeli zale migwaqo engenhla kungakapheli izinsuku ezinga-21, ukwehluleka ukwenza lokho kuzothathwa ngokuthi azikho, ebese kuqhutshekwa nokumenyezelwa noma nokungamenyezelwa kwemigwaqo engaphezulu.

Izethulo ziqondiswe ku: Ibamba LeMenenja: Engineering Services, Mr Robert Lindsay, okufanele zidluliselwe:

Ikheli lePosi: The Department of Transport, Private Bag X 9043, Pietermaritzburg, 3200 iFeksi: 033-355 8695 E-mail: robert.lindsav

@kzntransport.gov.za

## PROVINCIAL NOTICES • PROVINSIALE KENNISGEWINGS

## **PROVINCIAL NOTICE 189 OF 2016**

## DEPARTMENT OF COOPERATIVE GOVERNANCE AND TRADITIONAL AFFAIRS

LESS FORMAL TOWNSHIP ESTABLISHMENT ACT, 1991: DESIGNATION OF LAND FOR LESS FORMAL SETTLEMENT: ERVEN 287, 364, 635 AND 682 OF INANDA B TO BE SUBDIVIDED INTO ERVEN 708 – 826 INANDA B, ETHEKWINI MUNICIPALITY

In terms of section 3(1)(b), 3(5) and 3(6)(a) of the Less Formal Township Establishment Act, 1991 (Act No. 113 of 1991), Erven 287, 364, 635 and 682 of Inanda B, to be subdivided into Erven 708 – 826 Inanda B, Registration Division FT, eThekwini Municipality, are declared a less formal settlement subject to the following conditions of establishment relating to land use management and the application of laws –

(a) the less formal settlement must be laid out and developed in accordance with Plan No. TA315/3/1.1 dated 20 August 2014;

(b) the KwaZulu-Natal Planning and Development Act, 2008 (Act No. 6 of 2008), is applicable to the less formal settlement, except for the provisions of sections 23(1), 40(1) and 75(1)(b) and (c) of the Act, which shall not apply to the establishment of the less formal settlement in accordance with the conditions of approval of application 2014/673; and

(c) the National Building Regulations and Building Standards Act, 1977 (Act No. 103 of 1977), and any other law that regulates building plan approval are applicable to the designated land.

### MRS N DUBE-NCUBE, MPL

Member of the Executive Council of the Province of KwaZulu-Natal responsible for Cooperative Governance and Traditional Affairs Date: 16 August 2016 File reference: 2014/673

## **PROVINSIALE KENNISGEWING 189 VAN 2016**

## DEPARTEMENT VAN SAMEWERKENDE REGERING EN TRADISIONELE SAKE

WET OP MINDER FORMELE DORPSTIGTING, 1991: AANWYSING VAN GROND VIR MINDER FORMELE DORP: ERWE 287, 364, 635 EN 682 VAN INANDA B, OM ONDERVERDEEL TE WORD IN ERWE 708 – 826 INANDA B, ETHEKWINI MUNISIPALITEIT

Ingevolge artikel 3(1)(b), 3(5) en 3(6)(a) van die Wet op Minder Formele Dorpstigting, 1991 (Wet No. 113 van 1991), word Erwe 287, 364, 635 en 682 van Inanda B, om onderverdeel te word in Erwe 708 – 826 Inanda B, Registrasie-afdeling FT, eThekwini Munisipaliteit, verklaar as 'n minder formele dorp behoudens die volgende stigtingsvoorwaardes betreffende grondgebruiksbestuur en die toepassing van wette –

(a) die minder formele dorp moet uitgelê en ontwikkel word in ooreenstemming met Plan No. TA315/3/1.1 gedateer 20 Augustus 2014;

(b) die KwaZulu-Natal Wet op Beplanning en Ontwikkeling, 2008 (Wet No. 6 van 2008), is van toepassing op die minder formele dorp, uitgesonder die bepalings van artikels 23(1), 40(1) en 75(1)(b) en (c) van die Wet, wat nie van toepassing sal wees op die stigting van die minder formele dorp nie, in ooreenstemming met die goedkeuringsvoorwaardes van aansoek 2014/673; en

(c) die Wet op Nasionale Bouregulasies en Boustandaarde, 1977 (Wet No. 103 van 1977), en enige ander wet wat die goedkeuring van bouplanne reguleer, is van toepassing op die aangewese grond.

## MEV. N DUBE-NCUBE, LPW

Lid van Uitvoerende Raad van die Provinsie van KwaZulu-Natal verantwoordelik vir Samewerkende Regering en Tradisionele Sake Datum: 16 Augustus 2016 Lêerverwysing: 2014/673

#### UMNYANGO WEZOKUBUSA NGOKUBAMBISANA NEZOMDABU

## UMTHETHO WOKUSUNGULWA KWAMALOKISHI ANGAHLELEKILE NGOKUPHELELE, 1991: UKWABIWA KOMHLABA OKUZOKWAKHIWA KUWONA ILOKISHI ELINGAHLELEKILE NGOKUPHELELE: IZIZA 287, 364, 635 KANYE NESIZA 682 EZIZOHLUKANISWA IZIQEPHU KUBE YIZIZA 708 – 826 KWA-B ENANDA, KUMASIPALA WASETHEKWINI

Ngokwezigaba 3(1)(b), 3(5) no 3(6)(a) zoMthetho wokuSungulwa kwamaLokishi angaHlelekile ngokuPhelele, 1991 (uMthetho No. 113 ka 1991) iZiza 287, 364, 635 kanye neSiza 682 kwa-B eNanda, ezizohlukaniswa iziqephu kube yiZiza 708 – 826, isiGaba sokuBhaliswa ngu-FT, kuMasipala waseThekwini, zimenyenyezelwa njengelokishi elingahlelekile ngokuphelele kuncike kule mibandela elandelayo yokusungulwa kwelokishi ephathelene nokuphathwa kokusetshenziswa komhlaba kanye nokusebenza kwemithetho –

(a) ilokishi elingahlelekile ngokuphelele kumele limiswe futhi lakhiwe ngendlela ehambisana nepulani No. TA 315/3/1,1 yamhla zingama-20 kuNcwaba 2014;

(b) uMthetho wokuHlela neNtuthuko waKwaZulu-Natali, 2008 (uMthetho No. 6 ka 2008), uyasebenza emalokishini angahlelekile ngokuphelele, ngaphandle kwezihlinzeko zezigaba 23(1), 40(1), 75(1)(b) no (c) zoMthetho, ezingeke zisebenze ekusungulweni kwamalokishi angahlelekile ngokuphelele ngokuhambisana nemibandela yokugunyazwa kwesicelo 2014/673; kanye

(c) noMthetho wamaZinga oKwakha neMithethonqubo yoKwakha kaZwelonke, 1977 (uMthetho No. 103 ka 1977, neminye imithetho elawula ukuphasiswa kwamapulani okwakha iyasebenza emalokishini angahlelekile ngokuphelele.

#### NKK N. DUBE-NCUBE

iLungu loMkhandlu oPhethe esiFundazweni saKwaZulu-Natali elibhekele ezokuBusa ngokuBambisana nezoMdabu Usuku: 16 uNcwaba 2016 Inkomba yefayela: 2014/673

#### **PROVINCIAL NOTICE 190 OF 2016**



### Environmental Notification

Date: 10 November 2016

## <u>RE: Environmental Impact Assessment: Public Participation Process for proposed South</u> <u>Dunes Beach telecommunication mast Development. EDTEA Reference No: To be</u> <u>received.</u>

### Application for Environmental Authorisation to undertake the following activities

MTN Pty (Ltd), the applicant, has Appointed ACE Environmental Solutions as the competent Environmental Assessment Practitioner to apply for Environmental Authorisations in terms of "Listing Notice 3" MAPS (version 2 ,January 2011)EDTEA and Government Gazette R 985, published in terms of section 24(2) and 24M of the National Environmental Management Act, 1998 (Act 107 of 1998) on in Gazette R985, published on 4 December 2014

#### Proposed project Development:

The installation of a telecommunication communication mast. The mast will be a 25m high Monopole and the footprint will be 100 sq meters.

#### Location:

The proposed site for the South Dunes Beach site is located at Farm Cottonlands 1575, Portion 180 (-29.623111, 31.142389) within the eThekwini municipality

Interested and affected parties (I&APs) are invited to provide written comments. I&APs should refer and must provide their comments together with their name, contact details (preferred method of notification, e.g. e-mail address or fax number) and an indication of any direct business, financial, personal or other interest which they have in the application to the contact person indicated below within 30 days from the date of this notice. For a copy of the Basic Assessment and all related documents please refer to <u>www.ace-environmental.co.za</u> or alternatively contact the relevant contacts displayed below.

Should you have any further queries please call Gerhardus Uys on **014 001 7005** and / or **0714706772** or fax to 086 565 9264. Alternatively E-mail j.g@ace-environmental.co.za alternative acegerhardus@gmail.com

10-17

Your solution to any environmental challenge

PO BOX 782 Bela Bela 0480 - 13 Malebone Park , Bela Bela, 0480 - Fax: 086 565 9264 - www.ace-environmental.co.za - Company registration number: CK 2005/075/149/23

			transport Department: Transport Province of KwaZulu-Natal			GAZETTE LGKZNG44-2016- OCT REGION: ALL
1)	Ap	plication N	lumber: APP0048691	2)	Gazette Number: LG	KZNG44-2016-OCT
3)	ID I	<b>NO.</b> 75121	FNTSHINGILA 80653088 KLIPRIVER TAXI ASSOCIATION	4)	Applicant Address: 2043 NTSHOLA STRE EZAKHENI KWAZULU-NATAL 3381	ET
5)		sting Lice NO. 49103	nce Holder: ME NTSHINGILA 15503082	6)	Existing Licence Hol PRIVATE BAG 9948 LADYSMITH KWAZULU NATAL KWA-ZULU NATAL 2001	der Address:
7)	Тур	oe of appli	cation: NORMAL TRANSFER	8)	Operating Licence N	umber: LKNKZN0151810
9)	Veł	nicle Type	NOT AVAILABLE	10)	1 X 15 (SEATED) + 0	(STANDING)
11)	Reg	gion: UTH	UKELA			
12.1		8.EZAKHE	NI 'E' SECTION TO LADYSMITH/LYELL STF	REET 1	AXI RANK	
		turn left int offload, pro load and o Street, Alte left into Kir Outbound: From Illing	Road Tax Rank, turn right into Alfred Street, t	n LEFT castle l o Craw t into N t into I t into I	TO Helpmekaar Road Road and turn left into T shaw Road into Lyell Si furchison Street offload yell Street Taxi Rank. ht into Newcastle Road	, Danskraal load and Thompson Road, Illing Road treet turn left into Lyell along Murchison and turn N11, turn left into
		Driefonteir Taxi Rank.	Road, turn left into D287 Road along D287 o	ffload a	and load, turn left or rigl	ht into Esidakeni Burford
		NB: Load a	and Offload at approved areas only.			
		Lyell Stree proceed al	oved Taxi Rank in Lyell Street Taxi Rank, turn t into Crawshaw Road into Newcastle Road al ong Helpmekaar Road and turn right into Piete ad, turn left into Chief Luthuli Street proceed t	long N er's Ro	ewcastle road turn right ad, turn left into P333 F	Helpmekaar Road and Road, turn right into Moses



# transport

Department: Transport **Province of KwaZulu-Natal** 



**REGION: ALL** 

#### 12.2

CONDITIONS/RESTRICTIONS

1. Passengers may be picked up and/or set down only at designated Taxi Rank or Taxi Stop, which shall exclude Bus Stops.

2. On the inbound trip to Durban, Newcastle, Dundee, Colenso, Greytown no passengers may be picked up enroute from leaving the magisterial of Klipriver until reaching the destination rank.

3. On the return trip to KKlipriver, no passengers may be set down until reaching the Magisterial District of Klipriver.

4. Entry or ranking on private property is not permitted without permission of the Landlord, a copy of which must be supplied to the Board before issue operating licence.

5. Without having entered into an agreement with other operators on a common route, as contemplated by section 88 (2) (B) of Act 22 of 2000, the picking up or setting down of passengers on such route is not permitted. A copy of such agreement must be supplied to the Board.

6. At ranks, whether on -street or off-street, only the taxis that can be accommodated in the demarcated area may occupy the rank, excess vehicles must hold elsewhere at designated holding areas.

7. Rank permits or letters of authority must be produced in respect of all ranks in municipal arrears, in particular major towns and cities.

8. The allocation of any route or portion of a route is subject to the condition that it has been approved and allocated in good faith and that such route will be invalid should it transpire that the route or portion thereof will, or has caused conflict due to it having been approved based on incorrect or false information supplied to the Board or as a result of an error. In such instance the operating licence must be returned to the Board for correction.

9. The vehicle must be covered by motor vehicle insurance as well as personal liability insurance.

2			<b>transport</b> Department: Transport <b>Province of KwaZulu-Natal</b>			GAZETTE LGKZNG44-2016- OCT REGION: ALL
1)	Ар	plication N	Number: APP0050562	2)	Gazette Number: LG	KZNG44-2016-OCT
3)	ID As	NO. 49072	NGADI SA 25406083 NDWEDWE & DISTRICT TAXI OWNERS	4)	Applicant Address: MZINYATHI MISSION INANDA 4340	STATION
5)			nce Holder: NOT APPLICABLE APPLICABLE	6)	Existing Licence Hol NOT APPLICABLE	lder Address:
7)	Ту	pe of appli	cation: NEW OPERATING LICENCE	8)	Operating Licence N	umber: 1355116
9)	Ve	hicle Type	: MINIBUS TAXI	10)	1 X 9-16 (SEATED) +	0 (STANDING)
11)	Re	gion: GRE	ATER NORTH			
12.1		DURBAN 1.1 ENYO 1.2 EZIMF 1.3 GAWL 1.4 KWAG Mtshebhei 1.5 KWAS 1.6 MZINY 1.7 MAKH Mtshebhei 1.8 MANT and return 1.9 MEME Road P10 1.12 NJOE D1510, Ta 1.13 SIMA Road P10 1.14 KHUS	FROM NDWENDWE AND DISTRICT TO EN NI: From Enyoni D1613 to junction of P100, P ONDWENI: Road P716 junction with P100 to JLA: Road D1543, Ngonweni, P100 to Mtsheb GOQA/MSILILI: From Kwagoqo D869 to Ezimp ni and return EME: From Kwaseme, Road D1608 to Road I (ATHI: From Kwaseme, Road D1608 to Road I (ATHI: From Kwaseme Road D1608 to Mzinya ULUSENI: From Makhuluseni, Unnamed Roa ni and return OBELO: From Mantobelo Road 1538 into Roa C: From Meme, Unknown Road becoming Roa 0, along P100, along P100 to Mtshebheni and ENDWE: From Ndwedwe, Road P715 to its ju ZA: From Ngoza to Mtata on Unnamed Road, SOYINYE: From Njoboyinye on Road P102, bu famasi, becoming Road P100, along Road P MANE: From Simamane on Road D1513 via 0, along Road P100 to Mtshebheni and return SANEA3827 is from D870 to Khusane and the i and return	100 to Mtshe heni a oondwe P100, a athi and d, or, I adP715 d P157 return unction return ecomir 100 to Manga	Mtshebheni and return bheni and return nd return eni on Road P716 to P10 along road P100 to Mtsl d return 01514 to Mkhuze to Roa 5 to Road P100, along F 10, along P1510 pass T with Road P100, along to Road D870, P100, a ng Road P100, into Roa Mtshebheni and return ngeni on Road D1513 t	00, along Road P100 to hebheni and return ad P715 into Road P100 to Road P100 to Mtshebheni afamasi to its junction with P100 to Mtshebheni and long to Mtshebheni and d D1604, becoming Road becoming Road P715 into

	· · · · · · · · · · · · · · · · · · ·	
1 AN	transport transport	GAZETTE
25	Department:	LGKZNG44-2016-
	Transport	OCT
SUG.	Province of KwaZulu-Natal	<b>REGION: ALL</b>
12.2		
12.2	RETURN ROUTE: DURBAN TO MTSHEBHENI AND MANYASENI (1.1 TO 1.14) 4.1 From Rank 85 Field Street, into Albert Street, Umgeni Road, into North Cd 9M25), intoMR93, right into M27 pass Emtshebheni Police Station, left into Re destination points(1.1 to 1.14) above. 4.2 From Rank 85 on Field Street, left into Leopold Street, into Canongate Ro right at Spaghetti Junction, int the N2, along the N2, into M27, pass Emtshebh proceed to any destination points (1.1 to 1.14) above. CONDITIONS 1: On Return Journey No Passengers to be Set down along The Route until Hho picked Up Along The Route (R102, M25, M27, P100) Until reaching Hholohho CONDITIONS 2: 1. Passengers May Be Picked Up and/or Set down Only at designated Taxi R Exclude Bus stops. 2. On the In Bound Trip Durban, No Passengers May Be Picked Up en Route Reaching Etna Lane or Field Street Taxi Rank. 3. On the return Trip To Ndwedwe, No Passengers May Be Set down until Re 4. Entry or Ranking On Private Property Is Not Permitted without Written Perr Which must Be Supplied On The Board. 5. Without Having Entered Into An agreement With Other operators On A Cor Section 88(2)(B) Of Act 22 Of 2000, The Picking Up Or Setting Down Of pass Permitted. A Copy of Such agreement must Be Supplied to The Board. 6. At Ranks, whether On-Street or Off-Street, Only the taxis That Can Be Acc Area may occupy The Rank, Excess Vehicles Must Hold elsewhere at design	oad P100 and proceed to any of bad, into the Western Freeway (N3), beni Police Station, left into P100 and olohholo, but Passengers Can be olo) Rank or Taxi Stop, Which Shall e from Entering Hholohholo, Until eaching Hholohholo. mission On The Landlord, A Copy Of mmon Route, As Contemplated By sengers On Such Route Is Not commodated In The Demarcated
12.3	<ul> <li>APPROVED ROUTES</li> <li>NDWEDWE AND DISTRICT TAXI ASSOCIATION</li> <li>ROUTE 1</li> <li>From Ndwedwe and District to Emtshebeni (Inanda SAP) and return or to Dur</li> <li>1.1. Enyoni: From Enyoni D1613 to junction of P100, P100 to Emtshebheni at</li> <li>1.2. Ezimpondweni: Road P716 junction with P100, a long P100 to Mtshebhe</li> <li>1.3. Gawula: Road D1543, Ngonweni, P100 to Mtshebheni; and return.</li> <li>1.4. Kwagoqo / Msilili: From Kwasoqo D869 to Ezimpondweni on Road P716,</li> <li>P100 to Mtshebheni; and return</li> <li>1.5. Kwaseme: From Kwaseme, Road D1608 to Road P100, a long road P10</li> <li>1.6. Mzinyathi: From Kwaseme, Road D1608 to Road P100, a long road P10</li> <li>1.6. Mzinyathi: From Kwaseme, Road D1608 to Mzinyathi and return;</li> <li>1.7. Makhuluseni: From Makhuluseni, Unnamed Road, or, D1514 to Mkhukuz</li> <li>Mtshebheni; and return.</li> <li>1.8. Mantobelo: From Mantobelo Road 1538 into Road P715 to Road P100, a long P157</li> <li>Road P100, a long P100 to Mtshebheni; and return.</li> <li>1.9. Meme: From Meme, Unknown Road becoming Road P1510, a long P157</li> <li>Road P100, a long P100 to Mtshebheni; and return.</li> <li>1.10. Ndwedwe: From Ndwedwe, Road P715 to its junction with Road P100, a return.</li> <li>1.11. Ngoza: From Ngoza to Matata on unnamed road, return to Road D870, return</li> <li>1.12. Njoboyinye: From Njoboyinye on Road P102, becoming Road P100, into D1510, Tafamasi, becoming Road P100, a long Road P100, into D1510, Tafamasi, becoming Road P100, a long Road P100 to Mtshebheni; an 1.13. Simamane: From Simamane on Road D1513 via Mangangeni on Road Road Road P100, a long Road P100 to Mtshebheni; an 1.14. Khusane: A3827 is from D870 to Khusane and then joining D1606 at Pf Manyaseni and return.</li> </ul>	nd return eni; and return. , Road P716 to P100, a long Road 10 to Mtshebheni; and return. ze to Road P715 into Road P100 to a long Road P100 to Mtshebheni; 10 pass Tafamasi to its junction with a long p100 to Mtshebheni; and P100, A long to Mtshebheni; and to Road D1604, becoming Road ind return D1513 becoming Road P715 into



# transport

Department: Transport **Province of KwaZulu-Natal** 



REGION: ALL

## 12.4 ROUTE 2

2. FROM TRANSIT RANK (1.1 TO 1.14) AT MTSHEBHENI AND MANYASENI TO DURBAN (FORWARD JOURNEY)

From any of the above points of origin (1.1 to 1.14), to Road P100, right into M27, left into MR93/M25, along M25 (Kwa Mashua Highway) -

2.1. Into North Coast Road (R102), pass Cannaught Bridge, into Umgeni Road, right into Leopold Street, right into Warwick Avenue, left into Etna Lane and proceed to Rank No. 420 in Etna Lane.

2.2. Into North Coast Road (R102), pass Cannaught Bridge, into Umgeni Road, right into Soldiers' Way, right into Queen Street, right into Field Street and proceed to Rank No. 85 on Field Street.

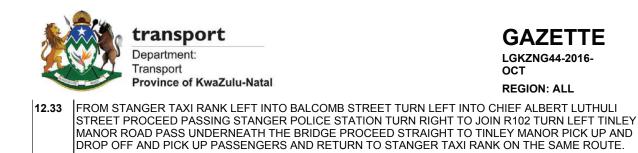
2.3. Into North Coast (R102), pass Cannaught Bridge, into Umgeni Road, into Soldiers' Way, right into Queen Street, right in Field Street, proceed to Rank 85 on Field Street, continue along Field Street, left into Leopold Street, right into Warwick Avenue, left into Etna Lane and proceed to Rank No. 420 on Etna Lane.

		transport Department: Transport Province of KwaZulu-Natal		GAZETTE LGKZNG44-2016- OCT REGION: ALL
1)	Application I	Number: APP0050613	2)	Gazette Number: LGKZNG44-2016-OCT
3)	Applicant: H. ID NO. 66061 Association:		4)	Applicant Address: PO BOX82696 PMBURG 3200
5)	Existing Lice ID NO. NOT A	ence Holder: NOT APPLICABLE APPLICABLE	6)	Existing Licence Holder Address: NOT APPLICABLE
7)	Type of appl	ication: NEW OPERATING LICENCE	8)	Operating Licence Number: NOTAVAILABLE
9)	Vehicle Type	: OTHER	10)	1 X 0 (SEATED)
11)	Region: UMC	GUNGUNDLOVU		
12.1	MORNING	G 06:00 - 08:00		
	TO DEVO LANGENH VICTORIA STREET, PRINCE A	NSHIVE, RIGHT LANGENHOVEN, RIGHT TF IOVEN, LEFT ROY CAMPBELL, RIGHT NEV A, RIGHT PINE, DROP OFF AT ST CHRISTO RIGHT CHAPEL, LEFT LANGALIBALELE (LC ALFRED, DROP OFF AT PRINCE ALFRED PI	riton 'IIIE, F Pher' Dng M Rimar	
	AFTERNO	00N 14:00 – 16:20		
	RETURN (EAST), R (GREYTO VICTORIA LEFT ROO	IGHT BHAMBATHA (GREYTOWN), LEFT IN WN), INTO CHURCH STREET, RIGHT OTTO	NGALII ITO FC ) STRE EFT N	BALELE (LONG MARKET), IEFT MASUKWANA DREST HILL PRIMARY, RETURN BHAMBATHA EET, LEFT PIETERMARITZ, RIGHT PINE, LEFT EVILLE, LEFT ROY CAMPBELL, RIGHT ARUM,

		5	<b>transport</b> Department: Transport Province of KwaZulu-Natal		GAZETTE LGKZNG44-2016- OCT REGION: ALL
1)	Applicati	on	Number: APP0081253	2)	Gazette Number: LGKZNG44-2016-OCT
3)		8011	C ZONDI 135506081 STANGER TAXI OWNERS ASSOCIATION	4)	Applicant Address: PO BOX 4555 KWADUKUZA
5)			ence Holder: NOT APPLICABLE APPLICABLE	6)	4450 <b>Existing Licence Holder Address:</b> NOT APPLICABLE
7)	Type of a	ppl	ication: NEW OPERATING LICENCE	8)	Operating Licence Number: NOTAVAILABLE
9)	Vehicle T	уре	: MIDIBUS	10)	1 X 22 (SEATED) + 0 (STANDING)
11)	Region:	LEN	ИВЕ		
12.1	Balcor and dr	nb S op I		t into F idge to	
12.2	Balcor Zinkwa set of	nb \$ azi, robo	Fort Pearson Tugela, turn left to join D 258 pro	t to joir	ner of Cato and Balcomb Street, turn left into n R102 proceed passing Newgeudeland, Darnal, and turn right into P459 proceed and turn left at the p off passengers and pick up passengers to Stange
12.3	right ir Luthul procee becom	nto E i Str ed p nes	Balcomb Street, turn left into Cato Street, turn eet, join R74 , pass Maphumulo, pass Kransko assing Seven Oak, pass New Hanover procee	right ir op and d with et turn	that the corner of Cato and Balcomb Street, turn nto Mahtma Ghandi Street which becomes Albert proceed with R74 proceed and turn left into R33 R33 and turn left to Bhambatha Road which left to Pietermaritzburg taxi rank (drop off and pick
12.4	Balcor into R pass F Ophor	nb \$ 66, † Huh ndw	Street , turn right into Gledowmill Road, turn lef turn right into R102 to Mthunzini, pass Mtunzin luwe, pass Mkhuze, turn right into P522/1 pas	ft into I ii , pas s Jozir R22, p	ner of Cato Street and Balcomb Street, turn left into R102 passing Mandini ,Gingindlovu and turn left as Empangeni using R102 join N2 to Mtubatuba ni proceed and turn right into P55/2 proceed to proceed until Manguzi then turn right into Manguzi er taxi rank )
12.5	Balcor picking into Sa Dolphi Boule Comp traffic using police into St	mb S g up alt F in C vard ens circl Ball stat	Street , turn right into Gledowmill Road, turn rig and dropping off at Etete proceed to Shakask Rock Road cross N2 Freeway proceed pass Siz rescent Road ,join Ocean Drive, join Dolphin O I Road proceed and turn into taxi stop next to S ation Beach Road , turn left to join Hawkins Ro le and turn left into Ballito business park ( drop ito Drive turn left to join N2 proceed turn left to tion, pass Stanger police station join Albert Lut ler taxi rank ( drop off and pick up passengers)	ght into raal ra zani sc Cresce Spar (d pad, lef odf an join S huli St ).	orner of Cato and Balcomb Street, turn left into o R102 pass Ntshawini, Mellville, Groutville start ailway station (pick and drop) proceed and turn left chool, pass Shell garage, pass Salt Rock Hotel ,join ent proceed and turn right into Compensation Beach drop off and pick up passengers), Return using ft into Ballito Drive pass Caltex garage proceed to a nd pick up passengers) Return to Stanger taxi rank alt Rock Road, turn right to join R102 pass Umhlali treet , turn right into Balcomb Street and turn left
12.6	RIGH <sup>-</sup> PASS LEFT	T IN ENC TO	TO KING SHAKA STREET TURN LEFT INTO GERS PASS KWANYONGO SPAZA SHOP AT	R74 F MAD RE TO	UNDUBE AND DROP OF PASSENGERS TURN DEMKHAMBINI STOP AT MADUNDUBE, DROP

	transport         Department:         Transport         Province of KwaZulu-Natal	GAZETTE LGKZNG44-2016- OCT REGION: ALL
12.7	Route 5. Stanger to Ballito BayFrom Stanger taxi rank at the corm Balcomb Street, turn right into Gledowmill Road, turn right into F picking up and dropping off at Etete proceed to Shakaskraal railv into Salt Rock Road cross N2 Freeway proceed pass Sizani scho Dolphin Crescent Road, join Ocean Drive, join Dolphin Crescent Boulevard Road proceed and turn into taxi stop next to Spar (dro Compensation Beach Road, turn left to join Hawkins Road, left i traffic circle and turn left into Ballito business park (drop off and using Ballito Drive turn left to join N2 proceed turn left to join Salt police station, pass Stanger police station join Albert Luthuli Stre into Stanger taxi rank (drop off and pick up passengers).	A102 pass Ntshawini, Mellville, Groutville start vay station (pick and drop) proceed and turn left bol, pass Shell garage, pass Salt Rock Hotel ,join proceed and turn right into Compensation Beach off and pick up passengers), Return using nto Ballito Drive pass Caltex garage proceed to a pick up passengers) Return to Stanger taxi rank Rock Road, turn right to join R102 pass Umhlali
12.8	FROM STANGER TAXI RANK TURN LEFT INTO BALCOMB ST TURN LEFT INTO R102 TURN RIGHT INTO R74 PROCEED TO PICK UP PASSENGERS AND RETURN TO STANGER TAXI R/	D BLYTHEDALE BEACH TO DROP OFF AND
12.9	FROM STANGER TAXI RANK TURN RIGHT INTO GLEDOW M ALONG R102 TURN LEFT AND PASS GROUTVILLE CLINIC P. THE CHARLOTEDALE RAILWAY STATION AT TURN LEFT TO PICK UP AND DROP PASSENGERS AND RETURN TO STAND	ASS ALDENVILLE PRIMARY SCHOOL PASS OCHARLOTEDALE INFORMAL SETTELMENT,
12.10	FROM STANGER TAXI RANK RIGHT TO BALCOMB STREET I PASSING STANGER POLICE STATION TURN RIGHT TO R102 ALONG CRANBOOK ROAD AND PASS ZILUNGISELE PRIOM/ SCHOOL BOTH ON THE LEFT AND AT CRANBROOK PICK AI STANGER TAXI RANK ON THE SAME ROUTE.	2 PASSING CRANBROOK ROAD PROCEED ARY SCHOOL AND MGIGIMBE PRIMARY
12.11	FROM STANGER TAXI RANK RIGHT INTO BALCOMB STREE INTO KING SHAKA ROAD PROCEED ALONG DOESBURGH R PASS EMPUMELELO CLINIC LEFT INTO DORINGKOP DROP ON TO STANGER TAXI RANK ON THE SAME ROUTE.	OAD TURN LEFT TO P10 PASS SHAKAMBULA
12.12	FROM STANGER TAXI RANK RIGHT BALCOMBE STREET TU STREET PROCEED PASSING STANGER POLICE STATION T R102TURN RIGHT ON COMPENSATION ROAD PROCEED TO UP PASSENGERS AND RETURN TO STANGER TAXI RANK O	URN RIGHT TO R102 PROCEED ALONG DRIEFONTEIN TAXI RANK DROP AND PICK
12.13	FROM STANGER TAXI RANK TURN LEFT TO BALCOMB STR LEFT TO R102 NORTH, PROCEED STRAIGHT UNTIL TURN L ROAD AFTER MAXWELL TURN RIGHT TO COMMERCIAL RO RANK. DROP OF AND PICK UP PASSENGERS AND RETURN ROUTE	EFT TO R34 TURN RIGHT TO UNNAMED AD AND TURN RIGHT INTO EMPANGENI B
12.14	FROM STANGER TAXI RANK TURN LEFT TO BALCOMB TUR R102 TURN RIGHT TO JOIN R74 PROCEED STRAIGHT UNTIL AND TURN TO THE FIRST LEFT TURN OFF TURN RIGHT TO TURN TO THE FIRST RIGHT PALM LAND PASSING B&B UP PASSENGERS AND RETURN TO STANGER TAXI RANK C	L YOU JOIN N2 SOUTH FREEWAY PROCEED D226 AND CROSS OVER N2 FREEWAY, TO ETHEMBENI TWO DROP OFF AND PICK
12.15	FROM STANGER TAXI RANK TURN LEFT TO BALCOMB STR CROSS R102 THEN PROCEED ALONG GLEDOW MILL ROAD PASSENGERS TO GLEDOW MINI MARKET AND DROP OFF A GLEDOW MILL MINI MARKET AND DROP OFF AND PICK UP TAXI RANK IN THE SAME ROUTE.	PASSING GLEDOW SUGAR MILL DROP OFF
12.16	FROM STANGER TAXI RANK TURN LEFT INTO BELCOMB ST ROUTE, RIGHT INTO KING SHAKA STREET LEFT INTO R74, STREET INTO GREYTOWN TAXI RANK DROP OFF AND PIC TAXI RANK ON THE SAME ROUTE.	PROCEED AND TURN LEFT INTO DURBAN
12.17	FROM STANGER TAXI RANK TURN INTO BALCOMB STREET PASSING STANGER POLICE STATIONTURN RIGHT TO JOIN AT GROUTVILLE DROP OFF AND PICK UP PASSENGER AND DROP OFF AND PICK UP PASSENGERS AND RETURN TO S	R102 PASSING NONHLEVU HIGH SCHOOL DTURN RIGHT TO D393 AT GROUTVILLE
12.18	FROM STANGER TAXI RANK TURN RIGHT TO BALCOMB ST	REET AND LEFT TO ALBERT LUTHULI

	<b>transport</b> Department:         Transport         Province of KwaZulu-Natal	GAZETTE LGKZNG44-2016- OCT REGION: ALL
12.19	FROM STANGER TAXI RANK RIGHT INTO BALCOMB STREET LEFT INTO KING SHAKA PROCEED INTO DOESBURG ROAD, LEFT INTO I PICK UP PASSENGERS AND RETURN TO STANGER TAXI RANK ON	LINDELANI ROAD DROP OFF AND
12.20	FROM STANGER TAXI RANK LEFT ONTO BALCOMB STREET TURN LEFT INTO R102 RIGHT INTO R74 PROCEED TO JOIN N2 NORTH FF PLAZA, PROCEED UNTIL TURN RIGHT TO JOIN TO JOIN R618 TURN RIGHT INTO MTUBATUBA TAXI RANK, DROP OFF AND PICK UP RET THE SAME ROUTE.	REEWAY PASS MTHUNZINI TOLL N LEFT TO INYATHI ROAD AND TURN
12.21	FROM STANGER TAXI RANK LEFT BALCOMB STREET, TURN RIGHT RIGHT TO R102 TURN RIGHT INTO NEW GEELERLAND AND DROP RETURN TO STANGER TYAXI RANK ON THE SAME ROUTE.	
12.22	FROM STANGER TAXI RANK TURN INTO BALCOMB STREET TURN PASSING STANGER POLICE STATION TURN INTO R102 TURN RIGH TO NKOBONGO TOWNSHIP DROP OFF AND PICK UP PASSENGER RANK ON THE SAME ROUTE.	HT INTO CEMETERY ROAD PROCEED
12.23	FROM STANGER TAXI RANK TURN RIGHT TO BALCOMB STREET T STREET PROCEED STANGER PASSING POLICE STATION JOIN R10 CROSSING AND TURN RIGHT INTO NTSHAWINI AREA THEN LEFT A AND PICK PASSENGERS AND RETURN TO STANGER TAXI RANK O	02 TURN RIGHT AT GLEDOW AT MAGANGA COTTAGE TO DROP
12.24	FROM STANGER TAXI RANK TURN INTO BALCOMB STREET TURN LEFT INTO R102 TURN LEFT TO DARNALL ROAD TURN LEFT AND F NYATHIKAZI DROP OFF AND PICK UP PASSENGER AND RETURN T SAME ROUTE	PROCEED NYATHIKAZI PROCEED TO
12.25	FROM STANGER TAXI RANK LEFT TO BALCOMB STREET TURN LE RIGHT TO KING SHAKA ROAD PROCEED ALONG DOESBURG ROAI AND DROP OFF PASSENGERS AND RETURN TO STANGER TAXI RA	D TURN LEFT TO SANSOSI PICK UP
12.26	FROM STANGER TAXI RANK TURN INTO BALCOMB STREET TURN PASSING STANGER POLICE STATION TURN INTO R102 INTO SHAK SCHOOL ROAD PROCEED TO NKOBONGO TOWNSHIP DROP OFF RETURN TO STANGER TAXI RANK ON THE SAME ROUTE	ASKRAAL CBD TURN RIGHT INTO
12.27	FROM STANGER TAXI RANK TURN LEFT TO BALCOMB STREET TU TURN RIGHT INTO KING SHAKA, TURN LEFT INTO MAHATMA GAND STREET ALONG SHAKAVILLE, DROP OFF PASSENGER AND PICK U INTO SHAKAVILLE STREET LEFT TO SCHOOL STREET LEFT TO ME NOBAMBA RIGHT TO MFECANE AND DROP OFF AND PICK UP PAS STANGER TAXI RANK ON THE SAME ROUTE.	DI ROAD TURN RIGHT INTO CATO JP TURN LEFT TO BAUHINIA RIGHT DIMA RIGHT TO MAFAVUKE, RIGHT TO
12.28	FROM STANGER TAXI RANK TURN LEFT TO BALCOMB STREET TU PROCEED AND TURN RIGHT TO JOIN R102 ALONG R102 TURN LEF CROSSOVER N2 FREEWAY INTO SHEFIELD BEACH ROAD PROCEE OFF PASSENGERS PASSING CBD TO BP GARAGE TO SHEFIELD BE PASSENGERS AND RETURN TO STANGER TAXI RANK ON THE SAM	FT SALT ROCK ROAD AND ED SHEFIELD BEACH ROAD DROP EACH DROP OFF AND PICK UP
12.29	FROM STANGER TAXI RANK TURN INTO BALCOMB STREET TURN PASSING STANGER POLICE STATION TURN INTO R102 TURN RIGI SCHOOL TURN LEFT PROCEED TO SHOMBELA TOWNSHIP DROP RETURN TO STANGER TAXI RANK ON THE SAME ROUTE	HT TO ZIHLABATHINI PASSING LLOYD
12.30	FROM STANGER TAXI RANK TURN LEFT INTO BALCOMB STREET T ROAD TURN LEFT INTO R102 PROCEED TURN LEFT BDWOOD ROA HLOMENDLINI TOWNSHIP DROP OF AND PICK UP PASSENGERS A ON THE SAME ROUTE.	AD PASS BP GARAGE PROCEED
12.31	FROM STANGER TAXI RANK TURN INTO BALCOMB STREET TURN PROCEED PASSING STANGER POLICE STATION TURN RIGHT R102 TOWNSHIP DROP OFF AND PICK UP PASSENGER AND RETURN TO ROUTE.	2 PROCEED TUR4 RIGHT TETE
12.32	FROM STANGER TAXI RANK TURN LEFT TO BALCOMB STREET TU BEFORE PASSING GROUTVILLE HIGH SCHOOL THEN INTO D226 A DROP OFF AND PICK UP PASSENGERS and RETURN TO STANGER	T THEMBENI ONE (MJOSTY STOP) TO



			transport Department: Transport Province of KwaZulu-Natal		GAZETTE LGKZNG44-2016- OCT REGION: ALL	E
1)	Ар	plication N	lumber: APP0081255	2)	Gazette Number: LGKZNG44-2016-OCT	
3)	ΙD	NO. 53111	E NDLANZI 15685089 STANGER TAXI OWNERS ASSOCIATION	4)	<b>Applicant Address:</b> P.O BOX 4555 STANGER KWAZULU-NATAL	
5)			nce Holder: NOT APPLICABLE APPLICABLE	6)	4450 <b>Existing Licence Holder Address:</b> NOT APPLICABLE	
7)	Ту	pe of appli	cation: NEW OPERATING LICENCE	8)	Operating Licence Number: NOTAVAILA	BLE
9)	Ve	hicle Type	: MINIBUS	10)	1 X 15 (SEATED) + 0 (STANDING)	
11)	Re	gion: ILEN	IBE			
12.1		Balcomb S Zinkwazi, I set of robo taxi rank u	tanger to MandeniFrom Stanger taxi rank at th Street, turn right into Gledowmill Road, turn left Fort Pearson Tugela, turn left to join D 258 pro ts, proceed and turn left into Mandeni taxi ran sing the same route.	t to joir bceed a k, drop	n R102 proceed passing Newgeudeland, Dar and turn right into P459 proceed and turn lef p off passengers and pick up passengers to \$	rnal, t at the Stanger
12.2		Balcomb S and drop p	tanger to DarnalFrom Stanger taxi rank at the Street, turn right into Gledowmill Road, turn left bassengers) proceed and turn right, cross a br s at the corner of Nallah and Samardee Road	t into F idge to	R102 turn left into D 159 cross railway bridge owards Hullet Sugarmill drop off and pick up	
12.3		right into E Luthuli Stro proceed pa becomes [	anger to PietermaritzburgFrom Stanger taxi ra balcomb Street, turn left into Cato Street, turn eet, join R74, pass Maphumulo, pass Kransko assing Seven Oak, pass New Hanover procee Dr Chota Motala Road becoming Church Stree gers to Stanger taxi rank using the same route	right ir op and d with et turn	nto Mahtma Ghandi Street which becomes A d proceed with R74 proceed and turn left into R33 and turn left to Bhambatha Road which	lbert R33
12.4		Balcomb S into R66, t pass Hluhl Ophondwe	tanger to ManguziFrom Stanger taxi rank at th Street , turn right into Gledowmill Road, turn lef urn right into R102 to Mthunzini, pass Mtunzin uwe, pass Mkhuze, turn right into P522/1 pass en and drop off passengers proceed and join I Drop off and pick up passengers and back to S	ft into I ii , pas s Jozir R22, p	R102 passing Mandini ,Gingindlovu and turr s Empangeni using R102 join N2 to Mtubatu ni proceed and turn right into P55/2 proceed proceed until Manguzi then turn right into Mar	n left ba to
12.5		Balcomb S picking up into Salt R Dolphin Cr Boulevard Compensa traffic circl using Balli police stati	anger to Ballito BayFrom Stanger taxi rank at Street, turn right into Gledowmill Road, turn rig and dropping off at Etete proceed to Shakask ock Road cross N2 Freeway proceed pass Siz rescent Road, join Ocean Drive, join Dolphin O Road proceed and turn into taxi stop next to S ation Beach Road, turn left to join Hawkins Ro e and turn left into Ballito business park (drop to Drive turn left to join N2 proceed turn left to ion, pass Stanger police station join Albert Lut er taxi rank (drop off and pick up passengers)	ght into raal ra zani so Cresce Spar (d bad, lef off an join S huli St	b R102 pass Ntshawini, Mellville, Groutville si ailway station (pick and drop) proceed and to chool, pass Shell garage, pass Salt Rock Hot ant proceed and turn right into Compensation drop off and pick up passengers), Return usin ft into Ballito Drive pass Caltex garage proce and pick up passengers) Return to Stanger tax alt Rock Road, turn right to join R102 pass U	tart urn left tel ,join Beach ng ed to a ci rank Jmhlali
12.6		RIGHT IN PASSENG LEFT TO (	ANGER TAXI RANK TURN LEFT INTO BELC TO KING SHAKA STREET TURN LEFT INTO SERS PASS KWANYONGO SPAZA SHOP AT GLENDALE ROAD PASSING NYASENI STOI PICK UP AT RETURN TO STANGER TAXI R	R74 F MAD RE TO	PASS STANGER KEARSENEY, DROP OFF JUNDUBE AND DROP OF PASSENGERS T ) EMKHAMBINI STOP AT MADUNDUBE, DF	TURN

	<b>transport</b> Department:         Transport         Province of KwaZulu-Natal	GAZETTE LGKZNG44-2016- OCT REGION: ALL
12.7	Route 5.Stanger to Ballito BayFrom Stanger taxi rank at the Balcomb Street, turn right into Gledowmill Road, turn right picking up and dropping off at Etete proceed to Shakaskra into Salt Rock Road cross N2 Freeway proceed pass Siza Dolphin Crescent Road, join Ocean Drive, join Dolphin Cre Boulevard Road proceed and turn into taxi stop next to Sp Compensation Beach Road, turn left to join Hawkins Roa traffic circle and turn left into Ballito business park (drop of using Ballito Drive turn left to join N2 proceed turn left to jo police station, pass Stanger police station join Albert Luthe into Stanger taxi rank (drop off and pick up passengers).	t into R102 pass Ntshawini, Mellville, Groutville start al railway station (pick and drop) proceed and turn left ni school, pass Shell garage, pass Salt Rock Hotel, join escent proceed and turn right into Compensation Beach ar (drop off and pick up passengers), Return using d, left into Ballito Drive pass Caltex garage proceed to a ff and pick up passengers) Return to Stanger taxi rank bin Salt Rock Road, turn right to join R102 pass Umhlali
12.8	FROM STANGER TAXI RANK TURN LEFT INTO BALCC TURN LEFT INTO R102 TURN RIGHT INTO R74 PROCE PICK UP PASSENGERS AND RETURN TO STANGER T	ED TO BLYTHEDALE BEACH TO DROP OFF AND
12.9	FROM STANGER TAXI RANK TURN RIGHT INTO GLED ALONG R102 TURN LEFT AND PASS GROUTVILLE CL THE CHARLOTEDALE RAILWAY STATION AT TURN LE PICK UP AND DROP PASSENGERS AND RETURN TO	NIC PASS ALDENVILLE PRIMARY SCHOOL PASS FT TO CHARLOTEDALE INFORMAL SETTELMENT,
12.10	FROM STANGER TAXI RANK RIGHT TO BALCOMB ST PASSING STANGER POLICE STATION TURN RIGHT T ALONG CRANBOOK ROAD AND PASS ZILUNGISELE F SCHOOL BOTH ON THE LEFT AND AT CRANBROOK F STANGER TAXI RANK ON THE SAME ROUTE.	O R102 PASSING CRANBROOK ROAD PROCEED RIOMARY SCHOOL AND MGIGIMBE PRIMARY
12.11	FROM STANGER TAXI RANK RIGHT INTO BALCOMB S INTO KING SHAKA ROAD PROCEED ALONG DOESBU PASS EMPUMELELO CLINIC LEFT INTO DORINGKOP ON TO STANGER TAXI RANK ON THE SAME ROUTE.	RGH ROAD TURN LEFT TO P10 PASS SHAKAMBULA
12.12	FROM STANGER TAXI RANK RIGHT BALCOMBE STRE STREET PROCEED PASSING STANGER POLICE STAT R102TURN RIGHT ON COMPENSATION ROAD PROCE UP PASSENGERS AND RETURN TO STANGER TAXI R	ION TURN RIGHT TO R102 PROCEED ALONG ED TO DRIEFONTEIN TAXI RANK DROP AND PICK
12.13	FROM STANGER TAXI RANK TURN LEFT TO BALCOM LEFT TO R102 NORTH, PROCEED STRAIGHT UNTIL T ROAD AFTER MAXWELL TURN RIGHT TO COMMERCI RANK. DROP OF AND PICK UP PASSENGERS AND RE ROUTE	URN LEFT TO R34 TURN RIGHT TO UNNAMED AL ROAD AND TURN RIGHT INTO EMPANGENI B
12.14	FROM STANGER TAXI RANK TURN LEFT TO BALCOM R102 TURN RIGHT TO JOIN R74 PROCEED STRAIGHT AND TURN TO THE FIRST LEFT TURN OFF TURN RIG TURN TO THE FIRST RIGHT PALM LAND PASSING B& UP PASSENGERS AND RETURN TO STANGER TAXI F	UNTIL YOU JOIN N2 SOUTH FREEWAY PROCEED HT TO D226 AND CROSS OVER N2 FREEWAY, amp;B TO ETHEMBENI TWO DROP OFF AND PICK
12.15	FROM STANGER TAXI RANK TURN LEFT TO BALCOM CROSS R102 THEN PROCEED ALONG GLEDOW MILL PASSENGERS TO GLEDOW MINI MARKET AND DROF GLEDOW MILL MINI MARKET AND DROP OFF AND PIO TAXI RANK IN THE SAME ROUTE.	ROAD PASSING GLEDOW SUGAR MILL DROP OFF OFF AND PICK UP PASSENGERS PROCEED TO
12.16	FROM STANGER TAXI RANK TURN LEFT INTO BELCC ROUTE, RIGHT INTO KING SHAKA STREET LEFT INTO STREET INTO GREYTOWN TAXI RANK DROP OFF AN TAXI RANK ON THE SAME ROUTE.	R74, PROCEED AND TURN LEFT INTO DURBAN
12.17	FROM STANGER TAXI RANK TURN INTO BALCOMB S PASSING STANGER POLICE STATIONTURN RIGHT TO AT GROUTVILLE DROP OFF AND PICK UP PASSENGE DROP OFF AND PICK UP PASSENGERS AND RETURN	) JOIN R102 PASSING NONHLEVU HIGH SCHOOL R AND TURN RIGHT TO D393 AT GROUTVILLE
12.18	FROM STANGER TAXI RANK TURN RIGHT TO BALCO	MB STREET AND LEFT TO ALBERT LUTHULI

	transport         Department:         Transport         Province of KwaZulu-Natal	GAZETTE LGKZNG44-2016- OCT REGION: ALL
12.19	FROM STANGER TAXI RANK RIGHT INTO BALCOMB STREET LE INTO KING SHAKA PROCEED INTO DOESBURG ROAD, LEFT IN PICK UP PASSENGERS AND RETURN TO STANGER TAXI RANK	EFT INTO GLEDMILL ROAD, TURN RIGHT TO LINDELANI ROAD DROP OFF AND
12.20	FROM STANGER TAXI RANK LEFT ONTO BALCOMB STREET TU LEFT INTO R102 RIGHT INTO R74 PROCEED TO JOIN N2 NORTI PLAZA, PROCEED UNTIL TURN RIGHT TO JOIN TO JOIN R618 T RIGHT INTO MTUBATUBA TAXI RANK, DROP OFF AND PICK UP THE SAME ROUTE.	H FREEWAY PASS MTHUNZINI TOLL URN LEFT TO INYATHI ROAD AND TURN
12.21	FROM STANGER TAXI RANK LEFT BALCOMB STREET, TURN RI RIGHT TO R102 TURN RIGHT INTO NEW GEELERLAND AND DR RETURN TO STANGER TYAXI RANK ON THE SAME ROUTE.	
12.22	FROM STANGER TAXI RANK TURN INTO BALCOMB STREET TU PASSING STANGER POLICE STATION TURN INTO R102 TURN F TO NKOBONGO TOWNSHIP DROP OFF AND PICK UP PASSENG RANK ON THE SAME ROUTE.	RIGHT INTO CEMETERY ROAD PROCEED
12.23	FROM STANGER TAXI RANK TURN RIGHT TO BALCOMB STREE STREET PROCEED STANGER PASSING POLICE STATION JOIN CROSSING AND TURN RIGHT INTO NTSHAWINI AREA THEN LE AND PICK PASSENGERS AND RETURN TO STANGER TAXI RAN	R102 TURN RIGHT AT GLEDOW FT AT MAGANGA COTTAGE TO DROP
12.24	FROM STANGER TAXI RANK TURN INTO BALCOMB STREET TU LEFT INTO R102 TURN LEFT TO DARNALL ROAD TURN LEFT AN NYATHIKAZI DROP OFF AND PICK UP PASSENGER AND RETUF SAME ROUTE	ND PROCEED NYATHIKAZI PROCEED TO
12.25	FROM STANGER TAXI RANK LEFT TO BALCOMB STREET TURN RIGHT TO KING SHAKA ROAD PROCEED ALONG DOESBURG R AND DROP OFF PASSENGERS AND RETURN TO STANGER TAX	OAD TURN LEFT TO SANSOSI PICK UP
12.26	FROM STANGER TAXI RANK TURN INTO BALCOMB STREET TU PASSING STANGER POLICE STATION TURN INTO R102 INTO SI SCHOOL ROAD PROCEED TO NKOBONGO TOWNSHIP DROP O RETURN TO STANGER TAXI RANK ON THE SAME ROUTE	HAKASKRAAL CBD TURN RIGHT INTO
12.27	FROM STANGER TAXI RANK TURN LEFT TO BALCOMB STREET TURN RIGHT INTO KING SHAKA, TURN LEFT INTO MAHATMA G STREET ALONG SHAKAVILLE, DROP OFF PASSENGER AND PIC INTO SHAKAVILLE STREET LEFT TO SCHOOL STREET LEFT TO NOBAMBA RIGHT TO MFECANE AND DROP OFF AND PICK UP F STANGER TAXI RANK ON THE SAME ROUTE.	ANDI ROAD TURN RIGHT INTO CATO CK UP TURN LEFT TO BAUHINIA RIGHT MDIMA RIGHT TO MAFAVUKE, RIGHT TO
12.28	FROM STANGER TAXI RANK TURN LEFT TO BALCOMB STREET PROCEED AND TURN RIGHT TO JOIN R102 ALONG R102 TURN CROSSOVER N2 FREEWAY INTO SHEFIELD BEACH ROAD PRO OFF PASSENGERS PASSING CBD TO BP GARAGE TO SHEFIEL PASSENGERS AND RETURN TO STANGER TAXI RANK ON THE	LEFT SALT ROCK ROAD AND CEED SHEFIELD BEACH ROAD DROP D BEACH DROP OFF AND PICK UP
12.29	FROM STANGER TAXI RANK TURN INTO BALCOMB STREET TU PASSING STANGER POLICE STATION TURN INTO R102 TURN I SCHOOL TURN LEFT PROCEED TO SHOMBELA TOWNSHIP DR RETURN TO STANGER TAXI RANK ON THE SAME ROUTE	RIGHT TO ZIHLABATHINI PASSING LLOYD
12.30	FROM STANGER TAXI RANK TURN LEFT INTO BALCOMB STRE ROAD TURN LEFT INTO R102 PROCEED TURN LEFT BDWOOD HLOMENDLINI TOWNSHIP DROP OF AND PICK UP PASSENGEF ON THE SAME ROUTE.	ROAD PASS BP GARAGE PROCEED RS AND RETURN TO STANGER TAXI RANK
12.31	FROM STANGER TAXI RANK TURN INTO BALCOMB STREET TU PROCEED PASSING STANGER POLICE STATION TURN RIGHT I TOWNSHIP DROP OFF AND PICK UP PASSENGER AND RETURI ROUTE.	R102 PROCEED TUR4 RIGHT TETE
12.32	FROM STANGER TAXI RANK TURN LEFT TO BALCOMB STREET BEFORE PASSING GROUTVILLE HIGH SCHOOL THEN INTO D22 DROP OFF AND PICK UP PASSENGERS and RETURN TO STANC	26 AT THEMBENI ONE (MJOSTY STOP) TO




		<b>transport</b> Department: Transport <b>Province of KwaZulu-Natal</b>		GAZETTE LGKZNG44-2016- OCT REGION: ALL
1)	Application	Number: APP0081260	2)	Gazette Number: LGKZNG44-2016-OCT
3)	Applicant: N ID NO. 5311 Association		4)	Applicant Address: P.O BOX 4555 STANGER KWAZULU-NATAL
5)		ence Holder: NOT APPLICABLE APPLICABLE	6)	4450 <b>Existing Licence Holder Address:</b> NOT APPLICABLE
7)	Type of app	lication: NEW OPERATING LICENCE	8)	Operating Licence Number: NOTAVAILABLE
9)	Vehicle Typ	e: MINIBUS	10)	1 X 14 (SEATED) + 0 (STANDING)
11)	Region: ILE	MBE		
12.1	Balcomb and drop		't into F ridge to	
12.2	Balcomb Zinkwazi, set of rob	Fort Pearson Tugela, turn left to join D 258 pro	t to joir oceed	ner of Cato and Balcomb Street, turn left into in R102 proceed passing Newgeudeland, Darnal, and turn right into P459 proceed and turn left at the p off passengers and pick up passengers to Stanger
12.3	right into Luthuli St proceed p becomes	Balcomb Street, turn left into Cato Street, turn reet, join R74 , pass Maphumulo, pass Kransk bassing Seven Oak, pass New Hanover procee	right ii op and ed with et turn	ht at the corner of Cato and Balcomb Street, turn hto Mahtma Ghandi Street which becomes Albert I proceed with R74 proceed and turn left into R33 R33 and turn left to Bhambatha Road which left to Pietermaritzburg taxi rank (drop off and pick
12.4	Balcomb into R66, pass Hlut Ophondw	Street , turn right into Gledowmill Road, turn le turn right into R102 to Mthunzini, pass Mtunzir nluwe, pass Mkhuze, turn right into P522/1 pas	ft into ni , pas s Jozir R22, p	er of Cato Street and Balcomb Street, turn left into R102 passing Mandini ,Gingindlovu and turn left s Empangeni using R102 join N2 to Mtubatuba hi proceed and turn right into P55/2 proceed to roceed until Manguzi then turn right into Manguzi er taxi rank )
12.5	Balcomb picking up into Salt F Dolphin C Boulevard Compens traffic circ using Bal police sta	Street , turn right into Gledowmill Road, turn rig o and dropping off at Etete proceed to Shakasi Rock Road cross N2 Freeway proceed pass Si crescent Road ,join Ocean Drive, join Dolphin ( d Road proceed and turn into taxi stop next to s ation Beach Road , turn left to join Hawkins Ro le and turn left into Ballito business park ( drop ito Drive turn left to join N2 proceed turn left to	ght into craal ra zani so Cresce Spar (c bad, lei b off an b join S thuli St	orner of Cato and Balcomb Street, turn left into b R102 pass Ntshawini, Mellville, Groutville start hilway station (pick and drop) proceed and turn left chool, pass Shell garage, pass Salt Rock Hotel ,join nt proceed and turn right into Compensation Beach drop off and pick up passengers), Return using ft into Ballito Drive pass Caltex garage proceed to a d pick up passengers) Return to Stanger taxi rank alt Rock Road, turn right to join R102 pass Umhlali reet , turn right into Balcomb Street and turn left
12.6	RIGHT IN PASSEN LEFT TO	ITO KING SHAKA STREET TURN LEFT INTC GERS PASS KWANYONGO SPAZA SHOP A	) R74 F T MAD RE TC	UNDUBE AND DROP OF PASSENGERS TURN EMKHAMBINI STOP AT MADUNDUBE, DROP

12.7	Province of KwaZulu-Natal Route 5.Stanger to Ballito BayFrom Stanger taxi rank at the corner of Balcomb Street, turn right into Gledowmill Road, turn right into R102 p picking up and dropping off at Etete proceed to Shakaskraal railway st	REGION: ALL
12.7	Balcomb Street, turn right into Gledowmill Road, turn right into R102 p	Cato and Balcomb Street, turn left into
	into Salt Rock Road cross N2 Freeway proceed pass Sizani school, pa Dolphin Crescent Road ,join Ocean Drive, join Dolphin Crescent proce Boulevard Road proceed and turn into taxi stop next to Spar (drop off a Compensation Beach Road , turn left to join Hawkins Road, left into Ba traffic circle and turn left into Ballito business park (drop off and pick u using Ballito Drive turn left to join N2 proceed turn left to join Salt Rock police station, pass Stanger police station join Albert Luthuli Street , tu into Stanger taxi rank (drop off and pick up passengers).	pass Ntshawini, Mellville, Groutville start tation (pick and drop) proceed and turn left ass Shell garage, pass Salt Rock Hotel ,join eed and turn right into Compensation Beach and pick up passengers), Return using allito Drive pass Caltex garage proceed to a up passengers) Return to Stanger taxi rank < Road, turn right to join R102 pass Umhlali
12.8	FROM STANGER TAXI RANK TURN LEFT INTO BALCOMB STREE TURN LEFT INTO R102 TURN RIGHT INTO R74 PROCEED TO BLY PICK UP PASSENGERS AND RETURN TO STANGER TAXI RANK (	THEDALE BEACH TO DROP OFF AND
12.9	FROM STANGER TAXI RANK TURN RIGHT INTO GLEDOW MILL R ALONG R102 TURN LEFT AND PASS GROUTVILLE CLINIC PASS A THE CHARLOTEDALE RAILWAY STATION AT TURN LEFT TO CHA PICK UP AND DROP PASSENGERS AND RETURN TO STANGER T	ALDENVILLE PRIMARY SCHOOL PASS ARLOTEDALE INFORMAL SETTELMENT,
12.10	FROM STANGER TAXI RANK RIGHT TO BALCOMB STREET LEFT PASSING STANGER POLICE STATION TURN RIGHT TO R102 PAS ALONG CRANBOOK ROAD AND PASS ZILUNGISELE PRIOMARY S SCHOOL BOTH ON THE LEFT AND AT CRANBROOK PICK AND DF STANGER TAXI RANK ON THE SAME ROUTE.	SSING CRANBROOK ROAD PROCEED SCHOOL AND MGIGIMBE PRIMARY
12.11	FROM STANGER TAXI RANK RIGHT INTO BALCOMB STREET LEF INTO KING SHAKA ROAD PROCEED ALONG DOESBURGH ROAD PASS EMPUMELELO CLINIC LEFT INTO DORINGKOP DROP AND ON TO STANGER TAXI RANK ON THE SAME ROUTE.	TURN LEFT TO P10 PASS SHAKAMBULA
12.12	FROM STANGER TAXI RANK RIGHT BALCOMBE STREET TURN L STREET PROCEED PASSING STANGER POLICE STATION TURN R102TURN RIGHT ON COMPENSATION ROAD PROCEED TO DRI UP PASSENGERS AND RETURN TO STANGER TAXI RANK ON TH	RIGHT TO R102 PROCEED ALONG EFONTEIN TAXI RANK DROP AND PICK
12.13	FROM STANGER TAXI RANK TURN LEFT TO BALCOMB STREET LEFT TO R102 NORTH, PROCEED STRAIGHT UNTIL TURN LEFT ROAD AFTER MAXWELL TURN RIGHT TO COMMERCIAL ROAD AI RANK. DROP OF AND PICK UP PASSENGERS AND RETURN TO S ROUTE	TO R34 TURN RIGHT TO UNNAMED ND TURN RIGHT INTO EMPANGENI B
12.14	FROM STANGER TAXI RANK TURN LEFT TO BALCOMB TURN RIC R102 TURN RIGHT TO JOIN R74 PROCEED STRAIGHT UNTIL YOU AND TURN TO THE FIRST LEFT TURN OFF TURN RIGHT TO D226 TURN TO THE FIRST RIGHT PALM LAND PASSING B&B TO E UP PASSENGERS AND RETURN TO STANGER TAXI RANK ON TH	U JOIN N2 SOUTH FREEWAY PROCEED AND CROSS OVER N2 FREEWAY, THEMBENI TWO DROP OFF AND PICK
12.15	FROM STANGER TAXI RANK TURN LEFT TO BALCOMB STREET CROSS R102 THEN PROCEED ALONG GLEDOW MILL ROAD PASS PASSENGERS TO GLEDOW MINI MARKET AND DROP OFF AND F GLEDOW MILL MINI MARKET AND DROP OFF AND PICK UP PASS TAXI RANK IN THE SAME ROUTE.	SING GLEDOW SUGAR MILL DROP OFF PICK UP PASSENGERS PROCEED TO
12.16	FROM STANGER TAXI RANK TURN LEFT INTO BELCOMB STREE ROUTE, RIGHT INTO KING SHAKA STREET LEFT INTO R74, PROC STREET INTO GREYTOWN TAXI RANK DROP OFF AND PICK UP TAXI RANK ON THE SAME ROUTE.	CEED AND TURN LEFT INTO DURBAN
12.17	FROM STANGER TAXI RANK TURN INTO BALCOMB STREET TUR PASSING STANGER POLICE STATIONTURN RIGHT TO JOIN R102 AT GROUTVILLE DROP OFF AND PICK UP PASSENGER AND TUR DROP OFF AND PICK UP PASSENGERS AND RETURN TO STANG	2 PASSING NONHLEVU HIGH SCHOOL RN RIGHT TO D393 AT GROUTVILLE

STREET JOIN R102 PROCEED AND TURN RIGHT TO BALCOMB STREET AND LEFT TO ALBERT LOTHOLI MUSEUM TURN LEFT AT THE T JUNCTION PASS THE GRAVE YARD AT MELANDA TO DROP OF AND PICK UP PASSENGERS AND RETURN TO STANGER TAXI RANK ON THE SAME ROUTE.

	<b>transport</b> Department:         Transport         Province of KwaZulu-Natal	GAZETTE LGKZNG44-2016- OCT REGION: ALL
12.19	FROM STANGER TAXI RANK RIGHT INTO BALCOMB STI INTO KING SHAKA PROCEED INTO DOESBURG ROAD, I PICK UP PASSENGERS AND RETURN TO STANGER TAX	EFT INTO LINDELANI ROAD DROP OFF AND
12.20	FROM STANGER TAXI RANK LEFT ONTO BALCOMB STE LEFT INTO R102 RIGHT INTO R74 PROCEED TO JOIN N2 PLAZA, PROCEED UNTIL TURN RIGHT TO JOIN TO JOIN RIGHT INTO MTUBATUBA TAXI RANK, DROP OFF AND F THE SAME ROUTE.	2 NORTH FREEWAY PASS MTHUNZINI TOLL R618 TURN LEFT TO INYATHI ROAD AND TURN
12.21	FROM STANGER TAXI RANK LEFT BALCOMB STREET, T RIGHT TO R102 TURN RIGHT INTO NEW GEELERLAND RETURN TO STANGER TYAXI RANK ON THE SAME ROU	AND DROP OFF AND PICK UP PASSENGERS AND
12.22	FROM STANGER TAXI RANK TURN INTO BALCOMB STR PASSING STANGER POLICE STATION TURN INTO R102 TO NKOBONGO TOWNSHIP DROP OFF AND PICK UP PA RANK ON THE SAME ROUTE.	TURN RIGHT INTO CEMETERY ROAD PROCEED
12.23	FROM STANGER TAXI RANK TURN RIGHT TO BALCOME STREET PROCEED STANGER PASSING POLICE STATIC CROSSING AND TURN RIGHT INTO NTSHAWINI AREA T AND PICK PASSENGERS AND RETURN TO STANGER T	N JOIN R102 TURN RIGHT AT GLEDOW HEN LEFT AT MAGANGA COTTAGE TO DROP
12.24	FROM STANGER TAXI RANK TURN INTO BALCOMB STR LEFT INTO R102 TURN LEFT TO DARNALL ROAD TURN NYATHIKAZI DROP OFF AND PICK UP PASSENGER AND SAME ROUTE	LEFT AND PROCEED NYATHIKAZI PROCEED TO
12.25	FROM STANGER TAXI RANK LEFT TO BALCOMB STREE RIGHT TO KING SHAKA ROAD PROCEED ALONG DOES AND DROP OFF PASSENGERS AND RETURN TO STAND	BURG ROAD TURN LEFT TO SANSOSI PICK UP
12.26	FROM STANGER TAXI RANK TURN INTO BALCOMB STF PASSING STANGER POLICE STATION TURN INTO R102 SCHOOL ROAD PROCEED TO NKOBONGO TOWNSHIP I RETURN TO STANGER TAXI RANK ON THE SAME ROUT	INTO SHAKASKRAAL CBD TURN RIGHT INTO DROP OFF AND PICK UP PASSENGER AND
12.27	FROM STANGER TAXI RANK TURN LEFT TO BALCOMB TURN RIGHT INTO KING SHAKA, TURN LEFT INTO MAH, STREET ALONG SHAKAVILLE, DROP OFF PASSENGER INTO SHAKAVILLE STREET LEFT TO SCHOOL STREET I NOBAMBA RIGHT TO MFECANE AND DROP OFF AND PI STANGER TAXI RANK ON THE SAME ROUTE.	ATMA GANDI ROAD TURN RIGHT INTO CATO AND PICK UP TURN LEFT TO BAUHINIA RIGHT LEFT TO MDIMA RIGHT TO MAFAVUKE, RIGHT TO
12.28	FROM STANGER TAXI RANK TURN LEFT TO BALCOMB PROCEED AND TURN RIGHT TO JOIN R102 ALONG R10 CROSSOVER N2 FREEWAY INTO SHEFIELD BEACH RO OFF PASSENGERS PASSING CBD TO BP GARAGE TO S PASSENGERS AND RETURN TO STANGER TAXI RANK (	2 TURN LEFT SALT ROCK ROAD AND AD PROCEED SHEFIELD BEACH ROAD DROP HEFIELD BEACH DROP OFF AND PICK UP
12.29	FROM STANGER TAXI RANK TURN INTO BALCOMB STR PASSING STANGER POLICE STATION TURN INTO R102 SCHOOL TURN LEFT PROCEED TO SHOMBELA TOWNS RETURN TO STANGER TAXI RANK ON THE SAME ROUT	TURN RIGHT TO ZIHLABATHINI PASSING LLOYD HIP DROP OFF AND PICK UP PASSENGER AND
12.30	FROM STANGER TAXI RANK TURN LEFT INTO BALCOM ROAD TURN LEFT INTO R102 PROCEED TURN LEFT BD HLOMENDLINI TOWNSHIP DROP OF AND PICK UP PASS ON THE SAME ROUTE.	WOOD ROAD PASS BP GARAGE PROCEED
12.31	FROM STANGER TAXI RANK TURN INTO BALCOMB ST PROCEED PASSING STANGER POLICE STATION TURN TOWNSHIP DROP OFF AND PICK UP PASSENGER AND ROUTE.	RIGHT R102 PROCEED TUR4 RIGHT TETE
12.32	FROM STANGER TAXI RANK TURN LEFT TO BALCOMB BEFORE PASSING GROUTVILLE HIGH SCHOOL THEN IN DROP OFF AND PICK UP PASSENGERS and RETURN TO	TO D226 AT THEMBENI ONE (MJOSTY STOP) TO



2			<b>transport</b> Department: Transport Province of KwaZulu-Natal		GAZETTE LGKZNG44-2016- OCT REGION: ALL
1)	Ap	plication N	Number: APP0081284	2)	Gazette Number: LGKZNG44-2016-OCT
3)	Ap ID	<b>plicant:</b> N/ <b>NO.</b> 75011	A DUBE	4)	Applicant Address: P O BOX 4555 KWADUKUZA 4450
5)			nce Holder: NOT APPLICABLE APPLICABLE	6)	Existing Licence Holder Address: NOT APPLICABLE
7)	Туј	pe of appli	cation: NEW OPERATING LICENCE	8)	Operating Licence Number: NOTAVAILABLE
9)	Ve	hicle Type	: MINIBUS	10)	1 X 15 (SEATED) + 0 (STANDING)
11)	Re	gion: ILEN	1BE		
12.1		Balcomb S and drop p		into R dge to	
12.2		Route 2.Stanger to MandeniFrom Stanger taxi rank at the corner of Cato and Balcomb Street, turn left into Balcomb Street, turn right into Gledowmill Road, turn left to join R102 proceed passing Newgeudeland, Darnal, Zinkwazi, Fort Pearson Tugela, turn left to join D 258 proceed and turn right into P459 proceed and turn left at the set of robots, proceed and turn left into Mandeni taxi rank, drop off passengers and pick up passengers to Stange taxi rank using the same route.			
12.3		Route 3.Stanger to PietermaritzburgFrom Stanger taxi rank right at the corner of Cato and Balcomb Street, turn right into Balcomb Street, turn left into Cato Street, turn right into Mahtma Ghandi Street which becomes Albert Luthuli Street, join R74, pass Maphumulo, pass Kranskop and proceed with R74 proceed and turn left into R33 proceed passing Seven Oak, pass New Hanover proceed with R33 and turn left to Bhambatha Road which becomes Dr Chota Motala Road becoming Church Street turn left to Pietermaritzburg taxi rank (drop off and pic up passengers to Stanger taxi rank using the same route.)			nto Mahtma Ghandi Street which becomes Albert proceed with R74 proceed and turn left into R33 R33 and turn left to Bhambatha Road which
12.4		Route 4.Stanger to ManguziFrom Stanger taxi rank at the corner of Cato Street and Balcomb Street, turn left into Balcomb Street, turn right into Gledownill Road, turn left into R102 passing Mandini ,Gingindlovu and turn left into R66, turn right into R102 to Mthunzini, pass Mtunzini , pass Empangeni using R102 join N2 to Mtubatuba pass Hluhluwe, pass Mkhuze, turn right into P522/1 pass Jozini proceed and turn right into P55/2 proceed to Ophondweni and drop off passengers proceed and join R22, proceed until Manguzi then turn right into Manguzi taxi rank (Drop off and pick up passengers and back to Stanger taxi rank )			
12.5		Route 5.Stanger to Ballito BayFrom Stanger taxi rank at the corner of Cato and Balcomb Street, turn left into Balcomb Street, turn right into Gledowmill Road, turn right into R102 pass Ntshawini, Mellville, Groutville start picking up and dropping off at Etete proceed to Shakaskraal railway station (pick and drop) proceed and turn left into Salt Rock Road cross N2 Freeway proceed pass Sizani school, pass Shell garage, pass Salt Rock Hotel join Dolphin Crescent Road ,join Ocean Drive, join Dolphin Crescent proceed and turn right into Compensation Beach Boulevard Road proceed and turn into taxi stop next to Spar (drop off and pick up passengers), Return using Compensation Beach Road , turn left to join Hawkins Road, left into Ballito Drive pass Caltex garage proceed to a traffic circle and turn left into Ballito business park (drop off and pick up passengers) Return to Stanger taxi rank using Ballito Drive turn left to join N2 proceed turn left to join Salt Rock Road, turn right to join R102 pass Umhlali police station, pass Stanger police station join Albert Luthuli Street , turn right into Balcomb Street and turn left into Stanger taxi rank (drop off and pick up passengers).			
12.6		RIGHT IN PASSENG LEFT TO (	TO KING SHAKA STREET TURN LEFT INTO BERS PASS KWANYONGO SPAZA SHOP AT	R74 F MAD RE TO	UNDUBE AND DROP OF PASSENGERS TURN EMKHAMBINI STOP AT MADUNDUBE, DROP

	transport         Department:         Transport         Province of KwaZulu-Natal	GAZETTE LGKZNG44-2016- OCT REGION: ALL
12.7	Route 5.Stanger to Ballito BayFrom Stanger taxi rank at the corner Balcomb Street, turn right into Gledowmill Road, turn right into R picking up and dropping off at Etete proceed to Shakaskraal railw into Salt Rock Road cross N2 Freeway proceed pass Sizani schoo Dolphin Crescent Road, join Ocean Drive, join Dolphin Crescent p Boulevard Road proceed and turn into taxi stop next to Spar (drop Compensation Beach Road, turn left to join Hawkins Road, left in traffic circle and turn left into Ballito business park (drop off and p using Ballito Drive turn left to join N2 proceed turn left to join Salt police station, pass Stanger police station join Albert Luthuli Street into Stanger taxi rank (drop off and pick up passengers).	102 pass Ntshawini, Mellville, Groutville start ay station (pick and drop) proceed and turn left ol, pass Shell garage, pass Salt Rock Hotel ,join proceed and turn right into Compensation Beach off and pick up passengers), Return using to Ballito Drive pass Caltex garage proceed to a ick up passengers) Return to Stanger taxi rank Rock Road, turn right to join R102 pass Umhlali
12.8	FROM STANGER TAXI RANK TURN LEFT INTO BALCOMB STI TURN LEFT INTO R102 TURN RIGHT INTO R74 PROCEED TO PICK UP PASSENGERS AND RETURN TO STANGER TAXI RA	BLYTHEDALE BEACH TO DROP OFF AND
12.9	FROM STANGER TAXI RANK TURN RIGHT INTO GLEDOW MI ALONG R102 TURN LEFT AND PASS GROUTVILLE CLINIC PA THE CHARLOTEDALE RAILWAY STATION AT TURN LEFT TO PICK UP AND DROP PASSENGERS AND RETURN TO STANG	SS ALDENVILLE PRIMARY SCHOOL PASS CHARLOTEDALE INFORMAL SETTELMENT,
12.10	FROM STANGER TAXI RANK RIGHT TO BALCOMB STREET L PASSING STANGER POLICE STATION TURN RIGHT TO R102 ALONG CRANBOOK ROAD AND PASS ZILUNGISELE PRIOMA SCHOOL BOTH ON THE LEFT AND AT CRANBROOK PICK AN STANGER TAXI RANK ON THE SAME ROUTE.	PASSING CRANBROOK ROAD PROCEED RY SCHOOL AND MGIGIMBE PRIMARY
12.11	FROM STANGER TAXI RANK RIGHT INTO BALCOMB STREET INTO KING SHAKA ROAD PROCEED ALONG DOESBURGH RO PASS EMPUMELELO CLINIC LEFT INTO DORINGKOP DROP A ON TO STANGER TAXI RANK ON THE SAME ROUTE.	DAD TURN LEFT TO P10 PASS SHAKAMBULA
12.12	FROM STANGER TAXI RANK RIGHT BALCOMBE STREET TUP STREET PROCEED PASSING STANGER POLICE STATION TU R102TURN RIGHT ON COMPENSATION ROAD PROCEED TO UP PASSENGERS AND RETURN TO STANGER TAXI RANK O	IRN RIGHT TO R102 PROCEED ALONG DRIEFONTEIN TAXI RANK DROP AND PICK
12.13	FROM STANGER TAXI RANK TURN LEFT TO BALCOMB STRE LEFT TO R102 NORTH, PROCEED STRAIGHT UNTIL TURN LE ROAD AFTER MAXWELL TURN RIGHT TO COMMERCIAL ROA RANK. DROP OF AND PICK UP PASSENGERS AND RETURN ROUTE	EFT TO R34 TURN RIGHT TO UNNAMED
12.14	FROM STANGER TAXI RANK TURN LEFT TO BALCOMB TURN R102 TURN RIGHT TO JOIN R74 PROCEED STRAIGHT UNTIL AND TURN TO THE FIRST LEFT TURN OFF TURN RIGHT TO I TURN TO THE FIRST RIGHT PALM LAND PASSING B&B UP PASSENGERS AND RETURN TO STANGER TAXI RANK O	YOU JOIN N2 SOUTH FREEWAY PROCEED D226 AND CROSS OVER N2 FREEWAY, TO ETHEMBENI TWO DROP OFF AND PICK
12.15	FROM STANGER TAXI RANK TURN LEFT TO BALCOMB STRE CROSS R102 THEN PROCEED ALONG GLEDOW MILL ROAD PASSENGERS TO GLEDOW MINI MARKET AND DROP OFF A GLEDOW MILL MINI MARKET AND DROP OFF AND PICK UP F TAXI RANK IN THE SAME ROUTE.	PASSING GLEDOW SUGAR MILL DROP OFF ND PICK UP PASSENGERS PROCEED TO
12.16	FROM STANGER TAXI RANK TURN LEFT INTO BELCOMB STI ROUTE, RIGHT INTO KING SHAKA STREET LEFT INTO R74, F STREET INTO GREYTOWN TAXI RANK DROP OFF AND PICK TAXI RANK ON THE SAME ROUTE.	PROCEED AND TURN LEFT INTO DURBAN
12.17	FROM STANGER TAXI RANK TURN INTO BALCOMB STREET PASSING STANGER POLICE STATIONTURN RIGHT TO JOIN I AT GROUTVILLE DROP OFF AND PICK UP PASSENGER AND DROP OFF AND PICK UP PASSENGERS AND RETURN TO ST	R102 PASSING NONHLEVU HIGH SCHOOL TURN RIGHT TO D393 AT GROUTVILLE
12.18	FROM STANGER TAXI RANK TURN RIGHT TO BALCOMB STR	REET AND LEFT TO ALBERT LUTHULI

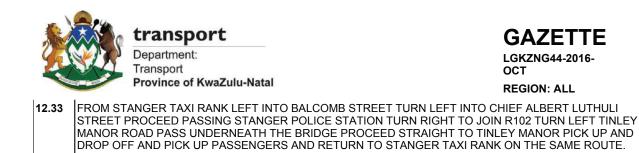
	<b>transport</b> Department:         Transport         Province of KwaZulu-Natal	GAZETTE LGKZNG44-2016- OCT REGION: ALL
12.19	FROM STANGER TAXI RANK RIGHT INTO BALCOMB STREET LEFT INTO KING SHAKA PROCEED INTO DOESBURG ROAD, LEFT INTO PICK UP PASSENGERS AND RETURN TO STANGER TAXI RANK ON	LINDELANI ROAD DROP OFF AND
12.20	FROM STANGER TAXI RANK LEFT ONTO BALCOMB STREET TURN LEFT INTO R102 RIGHT INTO R74 PROCEED TO JOIN N2 NORTH FI PLAZA, PROCEED UNTIL TURN RIGHT TO JOIN TO JOIN R618 TURI RIGHT INTO MTUBATUBA TAXI RANK, DROP OFF AND PICK UP RE THE SAME ROUTE.	REEWAY PASS MTHUNZINI TOLL N LEFT TO INYATHI ROAD AND TURN
12.21	FROM STANGER TAXI RANK LEFT BALCOMB STREET, TURN RIGH RIGHT TO R102 TURN RIGHT INTO NEW GEELERLAND AND DROP RETURN TO STANGER TYAXI RANK ON THE SAME ROUTE.	
12.22	FROM STANGER TAXI RANK TURN INTO BALCOMB STREET TURN PASSING STANGER POLICE STATION TURN INTO R102 TURN RIGI TO NKOBONGO TOWNSHIP DROP OFF AND PICK UP PASSENGER RANK ON THE SAME ROUTE.	HT INTO CEMETERY ROAD PROCEED
12.23	FROM STANGER TAXI RANK TURN RIGHT TO BALCOMB STREET T STREET PROCEED STANGER PASSING POLICE STATION JOIN R10 CROSSING AND TURN RIGHT INTO NTSHAWINI AREA THEN LEFT AND PICK PASSENGERS AND RETURN TO STANGER TAXI RANK C	02 TURN RIGHT AT GLEDOW AT MAGANGA COTTAGE TO DROP
12.24	FROM STANGER TAXI RANK TURN INTO BALCOMB STREET TURN LEFT INTO R102 TURN LEFT TO DARNALL ROAD TURN LEFT AND NYATHIKAZI DROP OFF AND PICK UP PASSENGER AND RETURN SAME ROUTE	PROCEED NYATHIKAZI PROCEED TO
12.25	FROM STANGER TAXI RANK LEFT TO BALCOMB STREET TURN LE RIGHT TO KING SHAKA ROAD PROCEED ALONG DOESBURG ROA AND DROP OFF PASSENGERS AND RETURN TO STANGER TAXI R	D TURN LEFT TO SANSOSI PICK UP
12.26	FROM STANGER TAXI RANK TURN INTO BALCOMB STREET TURN PASSING STANGER POLICE STATION TURN INTO R102 INTO SHAF SCHOOL ROAD PROCEED TO NKOBONGO TOWNSHIP DROP OFF RETURN TO STANGER TAXI RANK ON THE SAME ROUTE	ASKRAAL CBD TURN RIGHT INTO
12.27	FROM STANGER TAXI RANK TURN LEFT TO BALCOMB STREET TU TURN RIGHT INTO KING SHAKA, TURN LEFT INTO MAHATMA GAN STREET ALONG SHAKAVILLE, DROP OFF PASSENGER AND PICK U INTO SHAKAVILLE STREET LEFT TO SCHOOL STREET LEFT TO MI NOBAMBA RIGHT TO MFECANE AND DROP OFF AND PICK UP PAS STANGER TAXI RANK ON THE SAME ROUTE.	DI ROAD TURN RIGHT INTO CATO UP TURN LEFT TO BAUHINIA RIGHT DIMA RIGHT TO MAFAVUKE, RIGHT TO
12.28	FROM STANGER TAXI RANK TURN LEFT TO BALCOMB STREET TU PROCEED AND TURN RIGHT TO JOIN R102 ALONG R102 TURN LEI CROSSOVER N2 FREEWAY INTO SHEFIELD BEACH ROAD PROCE OFF PASSENGERS PASSING CBD TO BP GARAGE TO SHEFIELD B PASSENGERS AND RETURN TO STANGER TAXI RANK ON THE SA	FT SALT ROCK ROAD AND ED SHEFIELD BEACH ROAD DROP EACH DROP OFF AND PICK UP
12.29	FROM STANGER TAXI RANK TURN INTO BALCOMB STREET TURN PASSING STANGER POLICE STATION TURN INTO R102 TURN RIG SCHOOL TURN LEFT PROCEED TO SHOMBELA TOWNSHIP DROP RETURN TO STANGER TAXI RANK ON THE SAME ROUTE	HT TO ZIHLABATHINI PASSING LLOYD
12.30	FROM STANGER TAXI RANK TURN LEFT INTO BALCOMB STREET ROAD TURN LEFT INTO R102 PROCEED TURN LEFT BDWOOD ROA HLOMENDLINI TOWNSHIP DROP OF AND PICK UP PASSENGERS A ON THE SAME ROUTE.	AD PASS BP GARAGE PROCEED
12.31	FROM STANGER TAXI RANK TURN INTO BALCOMB STREET TURN PROCEED PASSING STANGER POLICE STATION TURN RIGHT R10 TOWNSHIP DROP OFF AND PICK UP PASSENGER AND RETURN TO ROUTE.	2 PROCEED TUR4 RIGHT TETE
12.32	FROM STANGER TAXI RANK TURN LEFT TO BALCOMB STREET TU BEFORE PASSING GROUTVILLE HIGH SCHOOL THEN INTO D226 A DROP OFF AND PICK UP PASSENGERS and RETURN TO STANGEF	T THEMBENI ONE (MJOSTY STOP) TO



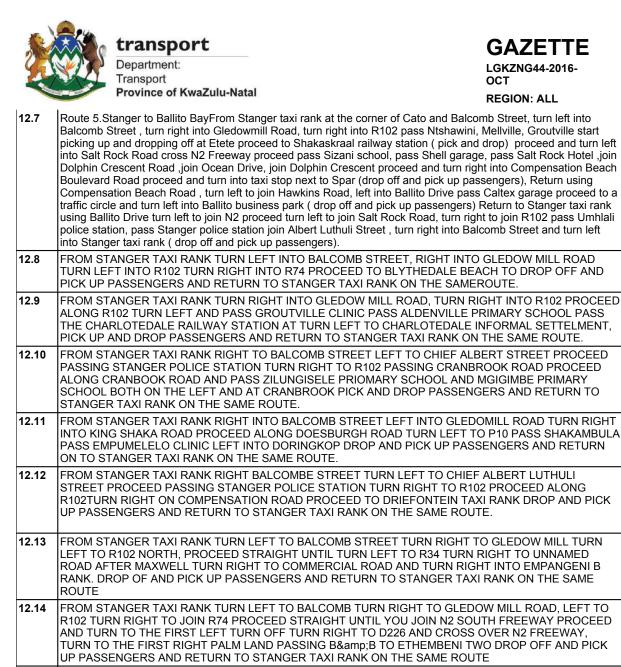
			<b>transport</b> Department: Transport Province of KwaZulu-Natal		GAZETTE LGKZNG44-2016- OCT REGION: ALL
1)	Ap	plication N	Jumber: APP0081315	2)	Gazette Number: LGKZNG44-2016-OCT
3)	Ap ID I	plicant: NA NO. 75011	A DUBE	4)	Applicant Address: P O BOX 4555 KWADUKUZA 4450
5)			nce Holder: NOT APPLICABLE APPLICABLE	6)	Existing Licence Holder Address: NOT APPLICABLE
7)	Тур	pe of appli	cation: NEW OPERATING LICENCE	8)	Operating Licence Number: NOTAVAILABLE
9)	Vel	hicle Type	: MINIBUS	10)	1 X 0 (SEATED) + 0 (STANDING)
11)	Re	gion: ILEN	IBE		
12.1		Balcomb S and drop p		into R dge to	
12.2		Balcomb S Zinkwazi, I set of robo	Fort Pearson Tugela, turn left to join D 258 pro	to joir	er of Cato and Balcomb Street, turn left into n R102 proceed passing Newgeudeland, Darnal, and turn right into P459 proceed and turn left at the o off passengers and pick up passengers to Stanger
12.3		Route 3.Stanger to PietermaritzburgFrom Stanger taxi rank right at the corner of Cato and Balcomb Street, turn right into Balcomb Street, turn left into Cato Street, turn right into Mahtma Ghandi Street which becomes Albert Luthuli Street, join R74, pass Maphumulo, pass Kranskop and proceed with R74 proceed and turn left into R33 proceed passing Seven Oak, pass New Hanover proceed with R33 and turn left to Bhambatha Road which becomes Dr Chota Motala Road becoming Church Street turn left to Pietermaritzburg taxi rank (drop off and pic up passengers to Stanger taxi rank using the same route.)			nto Mahtma Ghandi Street which becomes Albert proceed with R74 proceed and turn left into R33 R33 and turn left to Bhambatha Road which
12.4		Route 4.Stanger to ManguziFrom Stanger taxi rank at the corner of Cato Street and Balcomb Street, turn left into Balcomb Street, turn right into Gledownill Road, turn left into R102 passing Mandini ,Gingindlovu and turn left into R66, turn right into R102 to Mthunzini, pass Mtunzini , pass Empangeni using R102 join N2 to Mtubatuba pass Hluhluwe, pass Mkhuze, turn right into P52/1 pass Jozini proceed and turn right into P55/2 proceed to Ophondweni and drop off passengers proceed and join R22, proceed until Manguzi then turn right into Manguzi taxi rank (Drop off and pick up passengers and back to Stanger taxi rank )			
12.5		Route 5.Stanger to Ballito BayFrom Stanger taxi rank at the corner of Cato and Balcomb Street, turn left into Balcomb Street, turn right into Gledowmill Road, turn right into R102 pass Ntshawini, Mellville, Groutville start picking up and dropping off at Etete proceed to Shakaskraal railway station (pick and drop) proceed and turn left into Salt Rock Road cross N2 Freeway proceed pass Sizani school, pass Shell garage, pass Salt Rock Hotel join Dolphin Crescent Road ,join Ocean Drive, join Dolphin Crescent proceed and turn right into Compensation Beach Boulevard Road proceed and turn into taxi stop next to Spar (drop off and pick up passengers), Return using Compensation Beach Road , turn left to join Hawkins Road, left into Ballito Drive pass Caltex garage proceed to a traffic circle and turn left into Ballito business park (drop off and pick up passengers) Return to Stanger taxi rank using Ballito Drive turn left to join N2 proceed turn left to join Salt Rock Road, turn right to join R102 pass Umhlali police station, pass Stanger police station join Albert Luthuli Street , turn right into Balcomb Street and turn left into Stanger taxi rank (drop off and pick up passengers).			
12.6		RIGHT IN PASSENG LEFT TO (	TO KING SHAKA STREET TURN LEFT INTO SERS PASS KWANYONGO SPAZA SHOP AT	R74 F MAD RE TO	UNDUBE AND DROP OF PASSENGERS TURN EMKHAMBINI STOP AT MADUNDUBE, DROP

2	Department: Transport	GAZETTE LGKZNG44-2016- OCT
100	Province of KwaZulu-Natal	REGION: ALL
12.7	Route 5.Stanger to Ballito BayFrom Stanger taxi rank at the corner Balcomb Street , turn right into Gledowmill Road, turn right into R1 picking up and dropping off at Etete proceed to Shakaskraal railwa into Salt Rock Road cross N2 Freeway proceed pass Sizani schoo Dolphin Crescent Road ,join Ocean Drive, join Dolphin Crescent pu Boulevard Road proceed and turn into taxi stop next to Spar (drop Compensation Beach Road , turn left to join Hawkins Road, left int traffic circle and turn left into Ballito business park ( drop off and più using Ballito Drive turn left to join N2 proceed turn left to join Salt F police station, pass Stanger police station join Albert Luthuli Street into Stanger taxi rank ( drop off and pick up passengers).	02 pass Ntshawini, Mellville, Groutville start y station (pick and drop) proceed and turn left I, pass Shell garage, pass Salt Rock Hotel ,join roceed and turn right into Compensation Beach off and pick up passengers), Return using o Ballito Drive pass Caltex garage proceed to a ck up passengers) Return to Stanger taxi rank Rock Road, turn right to join R102 pass Umhlali
12.8	FROM STANGER TAXI RANK TURN LEFT INTO BALCOMB STR TURN LEFT INTO R102 TURN RIGHT INTO R74 PROCEED TO PICK UP PASSENGERS AND RETURN TO STANGER TAXI RAN	BLYTHEDALE BEACH TO DROP OFF AND
12.9	FROM STANGER TAXI RANK TURN RIGHT INTO GLEDOW MIL ALONG R102 TURN LEFT AND PASS GROUTVILLE CLINIC PAS THE CHARLOTEDALE RAILWAY STATION AT TURN LEFT TO C PICK UP AND DROP PASSENGERS AND RETURN TO STANGE	SS ALDENVILLE PRIMARY SCHOOL PASS CHARLOTEDALE INFORMAL SETTELMENT,
12.10	FROM STANGER TAXI RANK RIGHT TO BALCOMB STREET LE PASSING STANGER POLICE STATION TURN RIGHT TO R102 I ALONG CRANBOOK ROAD AND PASS ZILUNGISELE PRIOMAF SCHOOL BOTH ON THE LEFT AND AT CRANBROOK PICK AND STANGER TAXI RANK ON THE SAME ROUTE.	PASSING CRANBROOK ROAD PROCEED RY SCHOOL AND MGIGIMBE PRIMARY
12.11	FROM STANGER TAXI RANK RIGHT INTO BALCOMB STREET INTO KING SHAKA ROAD PROCEED ALONG DOESBURGH RO PASS EMPUMELELO CLINIC LEFT INTO DORINGKOP DROP A ON TO STANGER TAXI RANK ON THE SAME ROUTE.	AD TURN LEFT TO P10 PASS SHAKAMBULA
12.12	FROM STANGER TAXI RANK RIGHT BALCOMBE STREET TUR STREET PROCEED PASSING STANGER POLICE STATION TUI R102TURN RIGHT ON COMPENSATION ROAD PROCEED TO I UP PASSENGERS AND RETURN TO STANGER TAXI RANK ON	RN RIGHT TO R102 PROCEED ALONG DRIEFONTEIN TAXI RANK DROP AND PICK
12.13	FROM STANGER TAXI RANK TURN LEFT TO BALCOMB STREI LEFT TO R102 NORTH, PROCEED STRAIGHT UNTIL TURN LEI ROAD AFTER MAXWELL TURN RIGHT TO COMMERCIAL ROA RANK. DROP OF AND PICK UP PASSENGERS AND RETURN T ROUTE	FT TO R34 TURN RIGHT TO UNNAMED D AND TURN RIGHT INTO EMPANGENI B
12.14	FROM STANGER TAXI RANK TURN LEFT TO BALCOMB TURN R102 TURN RIGHT TO JOIN R74 PROCEED STRAIGHT UNTIL AND TURN TO THE FIRST LEFT TURN OFF TURN RIGHT TO D TURN TO THE FIRST RIGHT PALM LAND PASSING B&B T UP PASSENGERS AND RETURN TO STANGER TAXI RANK ON	YOU JOIN N2 SOUTH FREEWAY PROCEED 226 AND CROSS OVER N2 FREEWAY, O ETHEMBENI TWO DROP OFF AND PICK
12.15	FROM STANGER TAXI RANK TURN LEFT TO BALCOMB STREI CROSS R102 THEN PROCEED ALONG GLEDOW MILL ROAD F PASSENGERS TO GLEDOW MINI MARKET AND DROP OFF AN GLEDOW MILL MINI MARKET AND DROP OFF AND PICK UP PA TAXI RANK IN THE SAME ROUTE.	ASSING GLEDOW SUGAR MILL DROP OFF
12.16	FROM STANGER TAXI RANK TURN LEFT INTO BELCOMB STR ROUTE, RIGHT INTO KING SHAKA STREET LEFT INTO R74, PI STREET INTO GREYTOWN TAXI RANK DROP OFF AND PICK TAXI RANK ON THE SAME ROUTE.	ROCEED AND TURN LEFT INTO DURBAN
12.17	FROM STANGER TAXI RANK TURN INTO BALCOMB STREET T PASSING STANGER POLICE STATIONTURN RIGHT TO JOIN R AT GROUTVILLE DROP OFF AND PICK UP PASSENGER AND DROP OFF AND PICK UP PASSENGERS AND RETURN TO STA	2102 PASSING NONHLEVU HIGH SCHOOL TURN RIGHT TO D393 AT GROUTVILLE
12.18	FROM STANGER TAXI RANK TURN RIGHT TO BALCOMB STR	

	transport         Department:         Transport         Province of KwaZulu-Natal	GAZETTE LGKZNG44-2016- OCT REGION: ALL
12.19	FROM STANGER TAXI RANK RIGHT INTO BALCOMB STREET LEFT INTO KING SHAKA PROCEED INTO DOESBURG ROAD, LEFT INTO PICK UP PASSENGERS AND RETURN TO STANGER TAXI RANK O	LINDELANI ROAD DROP OFF AND
12.20	FROM STANGER TAXI RANK LEFT ONTO BALCOMB STREET TURI LEFT INTO R102 RIGHT INTO R74 PROCEED TO JOIN N2 NORTH F PLAZA, PROCEED UNTIL TURN RIGHT TO JOIN TO JOIN R618 TUF RIGHT INTO MTUBATUBA TAXI RANK, DROP OFF AND PICK UP RE THE SAME ROUTE.	REEWAY PASS MTHUNZINI TOLL
12.21	FROM STANGER TAXI RANK LEFT BALCOMB STREET, TURN RIGH RIGHT TO R102 TURN RIGHT INTO NEW GEELERLAND AND DROF RETURN TO STANGER TYAXI RANK ON THE SAME ROUTE.	
12.22	FROM STANGER TAXI RANK TURN INTO BALCOMB STREET TURN PASSING STANGER POLICE STATION TURN INTO R102 TURN RIG TO NKOBONGO TOWNSHIP DROP OFF AND PICK UP PASSENGER RANK ON THE SAME ROUTE.	GHT INTO CEMETERY ROAD PROCEED
12.23	FROM STANGER TAXI RANK TURN RIGHT TO BALCOMB STREET STREET PROCEED STANGER PASSING POLICE STATION JOIN R CROSSING AND TURN RIGHT INTO NTSHAWINI AREA THEN LEFT AND PICK PASSENGERS AND RETURN TO STANGER TAXI RANK	102 TURN RIGHT AT GLEDOW TAT MAGANGA COTTAGE TO DROP
12.24	FROM STANGER TAXI RANK TURN INTO BALCOMB STREET TURN LEFT INTO R102 TURN LEFT TO DARNALL ROAD TURN LEFT AND NYATHIKAZI DROP OFF AND PICK UP PASSENGER AND RETURN SAME ROUTE	PROCEED NYATHIKAZI PROCEED TO
12.25	FROM STANGER TAXI RANK LEFT TO BALCOMB STREET TURN LI RIGHT TO KING SHAKA ROAD PROCEED ALONG DOESBURG ROA AND DROP OFF PASSENGERS AND RETURN TO STANGER TAXI F	AD TURN LEFT TO SANSOSI PICK UP
12.26	FROM STANGER TAXI RANK TURN INTO BALCOMB STREET TURN PASSING STANGER POLICE STATION TURN INTO R102 INTO SHA SCHOOL ROAD PROCEED TO NKOBONGO TOWNSHIP DROP OFF RETURN TO STANGER TAXI RANK ON THE SAME ROUTE	KASKRAAL CBD TURN RIGHT INTO
12.27	FROM STANGER TAXI RANK TURN LEFT TO BALCOMB STREET T TURN RIGHT INTO KING SHAKA, TURN LEFT INTO MAHATMA GAN STREET ALONG SHAKAVILLE, DROP OFF PASSENGER AND PICK INTO SHAKAVILLE STREET LEFT TO SCHOOL STREET LEFT TO N NOBAMBA RIGHT TO MFECANE AND DROP OFF AND PICK UP PA STANGER TAXI RANK ON THE SAME ROUTE.	IDI ROAD TURN RIGHT INTO CATO UP TURN LEFT TO BAUHINIA RIGHT IDIMA RIGHT TO MAFAVUKE, RIGHT TO
12.28	FROM STANGER TAXI RANK TURN LEFT TO BALCOMB STREET T PROCEED AND TURN RIGHT TO JOIN R102 ALONG R102 TURN LE CROSSOVER N2 FREEWAY INTO SHEFIELD BEACH ROAD PROCE OFF PASSENGERS PASSING CBD TO BP GARAGE TO SHEFIELD I PASSENGERS AND RETURN TO STANGER TAXI RANK ON THE SA	EFT SALT ROCK ROAD AND EED SHEFIELD BEACH ROAD DROP BEACH DROP OFF AND PICK UP
12.29	FROM STANGER TAXI RANK TURN INTO BALCOMB STREET TURN PASSING STANGER POLICE STATION TURN INTO R102 TURN RIC SCHOOL TURN LEFT PROCEED TO SHOMBELA TOWNSHIP DROP RETURN TO STANGER TAXI RANK ON THE SAME ROUTE	GHT TO ZIHLABATHINI PASSING LLOYD
12.30	FROM STANGER TAXI RANK TURN LEFT INTO BALCOMB STREET ROAD TURN LEFT INTO R102 PROCEED TURN LEFT BDWOOD RC HLOMENDLINI TOWNSHIP DROP OF AND PICK UP PASSENGERS ON THE SAME ROUTE.	DAD PASS BP GARAGE PROCEED
12.31	FROM STANGER TAXI RANK TURN INTO BALCOMB STREET TUR PROCEED PASSING STANGER POLICE STATION TURN RIGHT R1 TOWNSHIP DROP OFF AND PICK UP PASSENGER AND RETURN T ROUTE.	02 PROCEED TUR4 RIGHT TETE
12.32	FROM STANGER TAXI RANK TURN LEFT TO BALCOMB STREET T BEFORE PASSING GROUTVILLE HIGH SCHOOL THEN INTO D226 J DROP OFF AND PICK UP PASSENGERS and RETURN TO STANGE	AT THEMBENI ONE (MJOSTY STOP) TO




			transport Department: Transport Province of KwaZulu-Natal		GAZETTE LGKZNG44-2016- OCT REGION: ALL
1)	Ар	plication I	Number: APP0081343	2)	Gazette Number: LGKZNG44-2016-OCT
3)	ID I	plicant: NANO. 75011 Sociation:		4)	Applicant Address: P O BOX 4555 KWADUKUZA 4450
5)			nce Holder: NOT APPLICABLE APPLICABLE	6)	Existing Licence Holder Address: NOT APPLICABLE
7)	Тур	be of appl	ication: NEW OPERATING LICENCE	8)	Operating Licence Number: NOTAVAILABLE
9)	Veł	nicle Type	: MINIBUS	10)	1 X 15 (SEATED) + 0 (STANDING)
11)	Reg	gion: ILEN	1BE		
12.1		Balcomb S and drop p		into R dge to	
12.2		Balcomb S Zinkwazi, set of robo	Fort Pearson Tugela, turn left to join D 258 pro	to joir	ner of Cato and Balcomb Street, turn left into n R102 proceed passing Newgeudeland, Darnal, and turn right into P459 proceed and turn left at the p off passengers and pick up passengers to Stange
12.3		Route 3.Stanger to PietermaritzburgFrom Stanger taxi rank right at the corner of Cato and Balcomb Street, turn right into Balcomb Street, turn left into Cato Street, turn right into Mahtma Ghandi Street which becomes Alber Luthuli Street, join R74, pass Maphumulo, pass Kranskop and proceed with R74 proceed and turn left into R33 proceed passing Seven Oak, pass New Hanover proceed with R33 and turn left to Bhambatha Road which becomes Dr Chota Motala Road becoming Church Street turn left to Pietermaritzburg taxi rank (drop off and pi up passengers to Stanger taxi rank using the same route.)			nto Mahtma Ghandi Street which becomes Albert d proceed with R74 proceed and turn left into R33 R33 and turn left to Bhambatha Road which
12.4		Route 4.Stanger to ManguziFrom Stanger taxi rank at the corner of Cato Street and Balcomb Street, turn left int Balcomb Street , turn right into Gledowmill Road, turn left into R102 passing Mandini ,Gingindlovu and turn left into R66, turn right into R102 to Mthunzini, pass Mtunzini , pass Empangeni using R102 join N2 to Mtubatuba pass Hluhluwe, pass Mkhuze, turn right into P522/1 pass Jozini proceed and turn right into P55/2 proceed to Ophondweni and drop off passengers proceed and join R22, proceed until Manguzi then turn right into Manguzi taxi rank( Drop off and pick up passengers and back to Stanger taxi rank )			
12.5		Route 5.Stanger to Ballito BayFrom Stanger taxi rank at the corner of Cato and Balcomb Street, turn left into Balcomb Street, turn right into Gledowmill Road, turn right into R102 pass Ntshawini, Mellville, Groutville start picking up and dropping off at Etete proceed to Shakaskraal railway station (pick and drop) proceed and turn left into Salt Rock Road cross N2 Freeway proceed pass Sizani school, pass Shell garage, pass Salt Rock Hotel ,join Dolphin Crescent Road ,join Ocean Drive, join Dolphin Crescent proceed and turn right into Compensation Beach Boulevard Road proceed and turn left to join Hawkins Road, left into Ballito Drive pass Caltex garage proceed to a traffic circle and turn left into Ballito business park (drop off and pick up passengers) Return to Stanger taxi rank using Ballito Drive turn left to join N2 proceed turn left to join Salt Rock Road, turn right to join R102 pass Umhlali police station, pass Stanger police station join Albert Luthuli Street , turn right into Balcomb Street and turn left into Stanger s).			
12.6		RIGHT IN PASSENG LEFT TO (	TO KING SHAKA STREET TURN LEFT INTO SERS PASS KWANYONGO SPAZA SHOP AT	R74 F MAD RE TO	UNDUBE AND DROP OF PASSENGERS TURN DEMKHAMBINI STOP AT MADUNDUBE, DROP



- 12.15 FROM STANGER TAXI RANK TURN LEFT TO BALCOMB STREET TURN RIGHT INTO GLEDOW MILL ROAD CROSS R102 THEN PROCEED ALONG GLEDOW MILL ROAD PASSING GLEDOW SUGAR MILL DROP OFF PASSENGERS TO GLEDOW MINI MARKET AND DROP OFF AND PICK UP PASSENGERS PROCEED TO GLEDOW MILL MINI MARKET AND DROP OFF AND PICK UP PASSENGERS AND RETURN TO STANGER TAXI RANK IN THE SAME ROUTE.
- 12.16 FROM STANGER TAXI RANK TURN LEFT INTO BELCOMB STREET TURN LEFT INTO GLEDOW MILL ROUTE, RIGHT INTO KING SHAKA STREET LEFT INTO R74, PROCEED AND TURN LEFT INTO DURBAN STREET INTO GREYTOWN TAXI RANK DROP OFF AND PICK UP PASSENGERS RETURN TO STANGER TAXI RANK ON THE SAME ROUTE.
- 12.17 FROM STANGER TAXI RANK TURN INTO BALCOMB STREET TURN LEFT INTO CHIEF ALBERT STREET PASSING STANGER POLICE STATIONTURN RIGHT TO JOIN R102 PASSING NONHLEVU HIGH SCHOOL AT GROUTVILLE DROP OFF AND PICK UP PASSENGER AND TURN RIGHT TO D393 AT GROUTVILLE DROP OFF AND PICK UP PASSENGERS AND RETURN TO STANGER TAXI RANK ON THE SAME ROUTE
   12.18 FROM STANGER TAXI RANK TURN RIGHT TO BALCOMB STREET AND LEFT TO ALBERT LUTHULI STREET JOIN R102 PROCEED AND TURN RIGHT TO NOKUKHANYA LUTHULI STREET PASS LUTHULI MUSEUM TURN LEFT AT THE T JUNCTION PASS THE GRAVE YARD AT MELANDA TO DROP OF AND PICK UP PASSENGERS AND RETURN TO STANGER TAXI RANK ON THE SAME ROUTE.

This gazette is also available free online at www.gpwonline.co.za

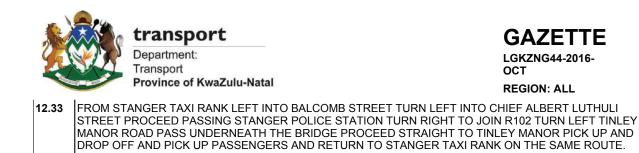
	<b>transport</b> Department:         Transport         Province of KwaZulu-Natal	GAZETTE LGKZNG44-2016- OCT REGION: ALL
12.19	FROM STANGER TAXI RANK RIGHT INTO BALCOMB STREET INTO KING SHAKA PROCEED INTO DOESBURG ROAD, LEFT PICK UP PASSENGERS AND RETURN TO STANGER TAXI RAN	NTO LINDELANI ROAD DROP OFF AND
12.20	FROM STANGER TAXI RANK LEFT ONTO BALCOMB STREET LEFT INTO R102 RIGHT INTO R74 PROCEED TO JOIN N2 NOR PLAZA, PROCEED UNTIL TURN RIGHT TO JOIN TO JOIN R618 RIGHT INTO MTUBATUBA TAXI RANK, DROP OFF AND PICK U THE SAME ROUTE.	TH FREEWAY PASS MTHUNZINI TOLL TURN LEFT TO INYATHI ROAD AND TURN
12.21	FROM STANGER TAXI RANK LEFT BALCOMB STREET, TURN RIGHT TO R102 TURN RIGHT INTO NEW GEELERLAND AND D RETURN TO STANGER TYAXI RANK ON THE SAME ROUTE.	
12.22	FROM STANGER TAXI RANK TURN INTO BALCOMB STREET PASSING STANGER POLICE STATION TURN INTO R102 TURN TO NKOBONGO TOWNSHIP DROP OFF AND PICK UP PASSEN RANK ON THE SAME ROUTE.	RIGHT INTO CEMETERY ROAD PROCEED
12.23	FROM STANGER TAXI RANK TURN RIGHT TO BALCOMB STR STREET PROCEED STANGER PASSING POLICE STATION JOI CROSSING AND TURN RIGHT INTO NTSHAWINI AREA THEN I AND PICK PASSENGERS AND RETURN TO STANGER TAXI R/	N R102 TURN RIGHT AT GLEDOW LEFT AT MAGANGA COTTAGE TO DROP
12.24	FROM STANGER TAXI RANK TURN INTO BALCOMB STREET LEFT INTO R102 TURN LEFT TO DARNALL ROAD TURN LEFT NYATHIKAZI DROP OFF AND PICK UP PASSENGER AND RET SAME ROUTE	AND PROCEED NYATHIKAZI PROCEED TO
12.25	FROM STANGER TAXI RANK LEFT TO BALCOMB STREET TUR RIGHT TO KING SHAKA ROAD PROCEED ALONG DOESBURG AND DROP OFF PASSENGERS AND RETURN TO STANGER T	ROAD TURN LEFT TO SANSOSI PICK UP
12.26	FROM STANGER TAXI RANK TURN INTO BALCOMB STREET PASSING STANGER POLICE STATION TURN INTO R102 INTO SCHOOL ROAD PROCEED TO NKOBONGO TOWNSHIP DROP RETURN TO STANGER TAXI RANK ON THE SAME ROUTE	SHAKASKRAAL CBD TURN RIGHT INTO
12.27	FROM STANGER TAXI RANK TURN LEFT TO BALCOMB STRE TURN RIGHT INTO KING SHAKA, TURN LEFT INTO MAHATMA STREET ALONG SHAKAVILLE, DROP OFF PASSENGER AND F INTO SHAKAVILLE STREET LEFT TO SCHOOL STREET LEFT NOBAMBA RIGHT TO MFECANE AND DROP OFF AND PICK UI STANGER TAXI RANK ON THE SAME ROUTE.	GANDI ROAD TURN RIGHT INTO CATO PICK UP TURN LEFT TO BAUHINIA RIGHT TO MDIMA RIGHT TO MAFAVUKE, RIGHT TO
12.28	FROM STANGER TAXI RANK TURN LEFT TO BALCOMB STRE PROCEED AND TURN RIGHT TO JOIN R102 ALONG R102 TUR CROSSOVER N2 FREEWAY INTO SHEFIELD BEACH ROAD PF OFF PASSENGERS PASSING CBD TO BP GARAGE TO SHEFIE PASSENGERS AND RETURN TO STANGER TAXI RANK ON TH	IN LEFT SALT ROCK ROAD AND ROCEED SHEFIELD BEACH ROAD DROP ELD BEACH DROP OFF AND PICK UP
12.29	FROM STANGER TAXI RANK TURN INTO BALCOMB STREET PASSING STANGER POLICE STATION TURN INTO R102 TURI SCHOOL TURN LEFT PROCEED TO SHOMBELA TOWNSHIP D RETURN TO STANGER TAXI RANK ON THE SAME ROUTE	N RIGHT TO ZIHLABATHINI PASSING LLOYD
12.30	FROM STANGER TAXI RANK TURN LEFT INTO BALCOMB STF ROAD TURN LEFT INTO R102 PROCEED TURN LEFT BDWOO HLOMENDLINI TOWNSHIP DROP OF AND PICK UP PASSENGI ON THE SAME ROUTE.	D ROAD PASS BP GARAGE PROCEED
12.31	FROM STANGER TAXI RANK TURN INTO BALCOMB STREET PROCEED PASSING STANGER POLICE STATION TURN RIGH TOWNSHIP DROP OFF AND PICK UP PASSENGER AND RETU ROUTE.	T R102 PROCEED TUR4 RIGHT TETE
12.32	FROM STANGER TAXI RANK TURN LEFT TO BALCOMB STRE BEFORE PASSING GROUTVILLE HIGH SCHOOL THEN INTO D DROP OFF AND PICK UP PASSENGERS and RETURN TO STA	226 AT THEMBENI ONE (MJOSTY STOP) TO



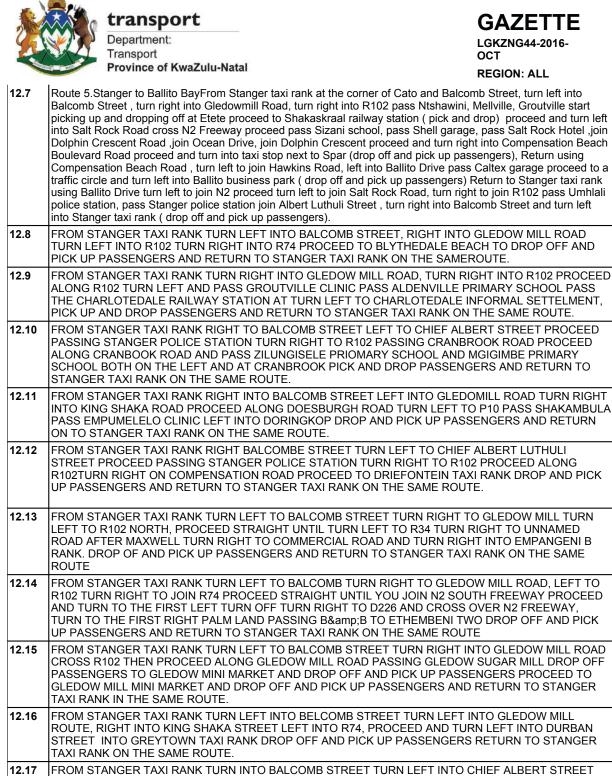
			transport Department: Transport Province of KwaZulu-Natal		GAZETTE LGKZNG44-2016- OCT REGION: ALL
1)	Applic	ation N	lumber: APP0081344	2)	Gazette Number: LGKZNG44-2016-OCT
3)	ID NO.	. 75011	A' DUBE 15323081 STANGER TAXI OWNERS ASSOCIATION	4)	Applicant Address: P O BOX 4555 KWADUKUZA 4450
5)			nce Holder: NOT APPLICABLE IPPLICABLE	6)	Existing Licence Holder Address: NOT APPLICABLE
7)	Туре с	of appli	cation: NEW OPERATING LICENCE	8)	Operating Licence Number: NOTAVAILABLE
9)	Vehicl	е Туре	: MINIBUS	10)	1 X 0 (SEATED) + 0 (STANDING)
11)	Regio	n: ILEN	IBE		
12.1	Bal and	comb S d drop p		t into F idge to	
12.2	Bal Zin set	comb S kwazi, I of robc	Fort Pearson Tugela, turn left to join D 258 pro	t to joir	ner of Cato and Balcomb Street, turn left into n R102 proceed passing Newgeudeland, Darnal, and turn right into P459 proceed and turn left at the o off passengers and pick up passengers to Stanger
12.3	righ Luti pro bec	nt into E huli Str ceed pa comes I	alcomb Street, turn left into Cato Street, turn eet, join R74 , pass Maphumulo, pass Kransko assing Seven Oak, pass New Hanover procee	right ir op and d with et turn	ht at the corner of Cato and Balcomb Street, turn nto Mahtma Ghandi Street which becomes Albert I proceed with R74 proceed and turn left into R33 R33 and turn left to Bhambatha Road which left to Pietermaritzburg taxi rank (drop off and pick
12.4	Bal into pas Opl	comb S R66, t s Hluhl hondwe	street , turn right into Gledowmill Road, turn le urn right into R102 to Mthunzini, pass Mtunzin uwe, pass Mkhuze, turn right into P522/1 pas	ft into I ii , pas s Jozir R22, p	er of Cato Street and Balcomb Street, turn left into R102 passing Mandini ,Gingindlovu and turn left is Empangeni using R102 join N2 to Mtubatuba ni proceed and turn right into P55/2 proceed to proceed until Manguzi then turn right into Manguzi er taxi rank )
12.5	Bal pick Dol Bou Cor traf usir poli into	Route 5.Stanger to Ballito BayFrom Stanger taxi rank at the corner of Cato and Balcomb Street, turn left into Balcomb Street, turn right into Gledowmill Road, turn right into R102 pass Ntshawini, Mellville, Groutville start picking up and dropping off at Etete proceed to Shakaskraal railway station (pick and drop) proceed and turn left into Salt Rock Road cross N2 Freeway proceed pass Sizani school, pass Shell garage, pass Salt Rock Hotel ,join Dolphin Crescent Road ,join Ocean Drive, join Dolphin Crescent proceed and turn right into Compensation Beach Boulevard Road proceed and turn into taxi stop next to Spar (drop off and pick up passengers), Return using Compensation Beach Road, turn left to join Hawkins Road, left into Ballito Drive pass Caltex garage proceed to a traffic circle and turn left into Ballito business park (drop off and pick up passengers) Return to Stanger taxi rank using Ballito Drive turn left to join N2 proceed turn left to join Salt Rock Road, turn right to join R102 pass Umhlali police station, pass Stanger police station join Albert Luthuli Street , turn right into Balcomb Street and turn left into Stanger taxi rank (drop off and pick up passengers).			
12.6	RIC PAS LEF	SHT IN SSENG FT TO (	TO KING SHAKA STREET TURN LEFT INTO ERS PASS KWANYONGO SPAZA SHOP AT	R74 F MAD RE TO	UNDUBE AND DROP OF PASSENGERS TURN EMKHAMBINI STOP AT MADUNDUBE, DROP



	<b>transport</b> Department:         Transport         Province of KwaZulu-Natal	GAZETTE LGKZNG44-2016- OCT REGION: ALL
12.19	FROM STANGER TAXI RANK RIGHT INTO BALCOMB STREET INTO KING SHAKA PROCEED INTO DOESBURG ROAD, LEFT PICK UP PASSENGERS AND RETURN TO STANGER TAXI RAN	NTO LINDELANI ROAD DROP OFF AND
12.20	FROM STANGER TAXI RANK LEFT ONTO BALCOMB STREET LEFT INTO R102 RIGHT INTO R74 PROCEED TO JOIN N2 NOR PLAZA, PROCEED UNTIL TURN RIGHT TO JOIN TO JOIN R618 RIGHT INTO MTUBATUBA TAXI RANK, DROP OFF AND PICK U THE SAME ROUTE.	TH FREEWAY PASS MTHUNZINI TOLL TURN LEFT TO INYATHI ROAD AND TURN
12.21	FROM STANGER TAXI RANK LEFT BALCOMB STREET, TURN RIGHT TO R102 TURN RIGHT INTO NEW GEELERLAND AND D RETURN TO STANGER TYAXI RANK ON THE SAME ROUTE.	
12.22	FROM STANGER TAXI RANK TURN INTO BALCOMB STREET PASSING STANGER POLICE STATION TURN INTO R102 TURN TO NKOBONGO TOWNSHIP DROP OFF AND PICK UP PASSEN RANK ON THE SAME ROUTE.	RIGHT INTO CEMETERY ROAD PROCEED
12.23	FROM STANGER TAXI RANK TURN RIGHT TO BALCOMB STR STREET PROCEED STANGER PASSING POLICE STATION JOI CROSSING AND TURN RIGHT INTO NTSHAWINI AREA THEN I AND PICK PASSENGERS AND RETURN TO STANGER TAXI R/	N R102 TURN RIGHT AT GLEDOW LEFT AT MAGANGA COTTAGE TO DROP
12.24	FROM STANGER TAXI RANK TURN INTO BALCOMB STREET LEFT INTO R102 TURN LEFT TO DARNALL ROAD TURN LEFT NYATHIKAZI DROP OFF AND PICK UP PASSENGER AND RET SAME ROUTE	AND PROCEED NYATHIKAZI PROCEED TO
12.25	FROM STANGER TAXI RANK LEFT TO BALCOMB STREET TUR RIGHT TO KING SHAKA ROAD PROCEED ALONG DOESBURG AND DROP OFF PASSENGERS AND RETURN TO STANGER T	ROAD TURN LEFT TO SANSOSI PICK UP
12.26	FROM STANGER TAXI RANK TURN INTO BALCOMB STREET PASSING STANGER POLICE STATION TURN INTO R102 INTO SCHOOL ROAD PROCEED TO NKOBONGO TOWNSHIP DROP RETURN TO STANGER TAXI RANK ON THE SAME ROUTE	SHAKASKRAAL CBD TURN RIGHT INTO
12.27	FROM STANGER TAXI RANK TURN LEFT TO BALCOMB STRE TURN RIGHT INTO KING SHAKA, TURN LEFT INTO MAHATMA STREET ALONG SHAKAVILLE, DROP OFF PASSENGER AND F INTO SHAKAVILLE STREET LEFT TO SCHOOL STREET LEFT NOBAMBA RIGHT TO MFECANE AND DROP OFF AND PICK UI STANGER TAXI RANK ON THE SAME ROUTE.	GANDI ROAD TURN RIGHT INTO CATO PICK UP TURN LEFT TO BAUHINIA RIGHT TO MDIMA RIGHT TO MAFAVUKE, RIGHT TO
12.28	FROM STANGER TAXI RANK TURN LEFT TO BALCOMB STRE PROCEED AND TURN RIGHT TO JOIN R102 ALONG R102 TUR CROSSOVER N2 FREEWAY INTO SHEFIELD BEACH ROAD PF OFF PASSENGERS PASSING CBD TO BP GARAGE TO SHEFIE PASSENGERS AND RETURN TO STANGER TAXI RANK ON TH	IN LEFT SALT ROCK ROAD AND ROCEED SHEFIELD BEACH ROAD DROP ELD BEACH DROP OFF AND PICK UP
12.29	FROM STANGER TAXI RANK TURN INTO BALCOMB STREET PASSING STANGER POLICE STATION TURN INTO R102 TURI SCHOOL TURN LEFT PROCEED TO SHOMBELA TOWNSHIP D RETURN TO STANGER TAXI RANK ON THE SAME ROUTE	N RIGHT TO ZIHLABATHINI PASSING LLOYD
12.30	FROM STANGER TAXI RANK TURN LEFT INTO BALCOMB STF ROAD TURN LEFT INTO R102 PROCEED TURN LEFT BDWOO HLOMENDLINI TOWNSHIP DROP OF AND PICK UP PASSENGI ON THE SAME ROUTE.	D ROAD PASS BP GARAGE PROCEED
12.31	FROM STANGER TAXI RANK TURN INTO BALCOMB STREET PROCEED PASSING STANGER POLICE STATION TURN RIGH TOWNSHIP DROP OFF AND PICK UP PASSENGER AND RETU ROUTE.	T R102 PROCEED TUR4 RIGHT TETE
12.32	FROM STANGER TAXI RANK TURN LEFT TO BALCOMB STRE BEFORE PASSING GROUTVILLE HIGH SCHOOL THEN INTO D DROP OFF AND PICK UP PASSENGERS and RETURN TO STA	226 AT THEMBENI ONE (MJOSTY STOP) TO



			transport Department: Transport Province of KwaZulu-Natal		GAZETTE LGKZNG44-2016- OCT REGION: ALL	
1)	Applic	cation N	lumber: APP0081345	2)	Gazette Number: LGKZNG44-2016-OCT	
3)	ID NO	.75011	A DUBE 15323081 STANGER TAXI OWNERS ASSOCIATION	4)	Applicant Address: P O BOX 4555 KWADUKUZA 4450	
5)			nce Holder: NOT APPLICABLE IPPLICABLE	6)	Existing Licence Holder Address: NOT APPLICABLE	
7)	Туре	of appli	cation: NEW OPERATING LICENCE	8)	Operating Licence Number: NOTAVAILABLE	
9)	Vehic	le Type	: MINIBUS	10)	1 X 15 (SEATED) + 0 (STANDING)	
11)	Regio	n: ILEN	IBE			
12.1	Ba	Route 1.Stanger to DarnalFrom Stanger taxi rank at the corner of Cato Street and Balcomb Street, turn left into Balcomb Street, turn right into Gledowmill Road, turn left into R102 turn left into D 159 cross railway bridge (pick and drop passengers) proceed and turn right, cross a bridge towards Hullet Sugarmill drop off and pick up passengers at the corner of Nallah and Samardee Road in Darnal.				
12.2	Route 2.Stanger to MandeniFrom Stanger taxi rank at the corner of Cato and Balcomb Street, turn left into Balcomb Street, turn right into Gledowmill Road, turn left to join R102 proceed passing Newgeudeland, Darnal, Zinkwazi, Fort Pearson Tugela, turn left to join D 258 proceed and turn right into P459 proceed and turn left at the set of robots, proceed and turn left into Mandeni taxi rank, drop off passengers and pick up passengers to Stange taxi rank using the same route.					
12.3	Route 3.Stanger to PietermaritzburgFrom Stanger taxi rank right at the corner of Cato and Balcomb Street, turn right into Balcomb Street, turn left into Cato Street, turn right into Mahtma Ghandi Street which becomes Albert Luthuli Street, join R74, pass Maphumulo, pass Kranskop and proceed with R74 proceed and turn left into R33 proceed passing Seven Oak, pass New Hanover proceed with R33 and turn left to Bhambatha Road which becomes Dr Chota Motala Road becoming Church Street turn left to Pietermaritzburg taxi rank (drop off and pick up passengers to Stanger taxi rank using the same route.)					
12.4	Ba into pas Op	lcomb S o R66, t ss Hluhl hondwe	street , turn right into Gledowmill Road, turn le urn right into R102 to Mthunzini, pass Mtunzin uwe, pass Mkhuze, turn right into P522/1 pas	ft into I ii , pas s Jozir R22, p	er of Cato Street and Balcomb Street, turn left into R102 passing Mandini ,Gingindlovu and turn left s Empangeni using R102 join N2 to Mtubatuba ni proceed and turn right into P55/2 proceed to roceed until Manguzi then turn right into Manguzi er taxi rank )	
12.5	Ba pic Do Bo Co tra usi pol inte	Icomb S king up o Salt R Iphin Cr ulevard mpensa ffic circle ng Balli ice stati o Stange	Street , turn right into Gledowmill Road, turn rig and dropping off at Etete proceed to Shakask ock Road cross N2 Freeway proceed pass Siz rescent Road ,join Ocean Drive, join Dolphin C Road proceed and turn into taxi stop next to S tition Beach Road , turn left to join Hawkins Ro e and turn left into Ballito business park ( drop to Drive turn left to join N2 proceed turn left to on, pass Stanger police station join Albert Lut er taxi rank ( drop off and pick up passengers)	yht into raal ra zani sc Cresce Spar (d bad, lef odf an join S huli St ).	orner of Cato and Balcomb Street, turn left into b R102 pass Ntshawini, Mellville, Groutville start hilway station (pick and drop) proceed and turn left chool, pass Shell garage, pass Salt Rock Hotel ,join nt proceed and turn right into Compensation Beach drop off and pick up passengers), Return using ft into Ballito Drive pass Caltex garage proceed to a id pick up passengers) Return to Stanger taxi rank alt Rock Road, turn right to join R102 pass Umhlali reet , turn right into Balcomb Street and turn left	
12.6	RIC PA LE	GHT IN SSENG FT TO (	TO KING SHAKA STREET TURN LEFT INTO ERS PASS KWANYONGO SPAZA SHOP AT	R74 F MAD RE TO	UNDUBE AND DROP OF PASSENGERS TURN EMKHAMBINI STOP AT MADUNDUBE, DROP	



12.17 INCOM STANGER HARMAN FORMINTO BALCOMB STREET FORM ELET FORM ELET FORM CHIEF ALBERT STREET FORM STANGER FAIL FORM TO STANGER FOR THE STREET AND LEVE HIGH SCHOOL AT GROUTVILLE DROP OFF AND PICK UP PASSENGERS AND RETURN TO STANGER TAXI RANK ON THE SAME ROUTE
 12.18 FROM STANGER TAXI RANK TURN RIGHT TO BALCOMB STREET AND LEFT TO ALBERT LUTHULI STREET JOIN R102 PROCEED AND TURN RIGHT TO NOKUKHANYA LUTHULI STREET PASS LUTHULI STREET AND LEFT TO ALBERT AND TURN RIGHT TO NOKUKHANYA LUTHULI STREET PASS LUTHULI STREET AND LEFT TO ALBERT AND TURN RIGHT TO NOKUKHANYA LUTHULI STREET PASS AND TURN RIGHT TO NOKUKHANYA STREET PASS AND TURN RIGHT TO PASS AND TURN RIGHT TO NOKUKHANYA STREET PASS AND TURN RIGHT TO P

MUSEUM TURN LEFT AT THE T JUNCTION PASS THE GRAVE YARD AT MELANDA TO DROP OF AND PICK UP PASSENGERS AND RETURN TO STANGER TAXI RANK ON THE SAME ROUTE.

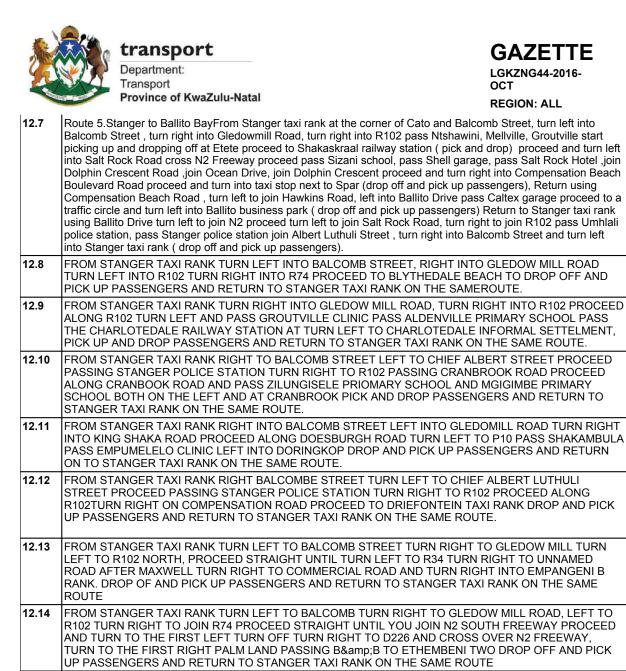
	<b>transport</b> Department:         Transport         Province of KwaZulu-Natal	GAZETTE LGKZNG44-2016- OCT REGION: ALL
12.19	FROM STANGER TAXI RANK RIGHT INTO BALCOMB STREET INTO KING SHAKA PROCEED INTO DOESBURG ROAD, LEFT PICK UP PASSENGERS AND RETURN TO STANGER TAXI RAI	INTO LINDELANI ROAD DROP OFF AND
12.20	FROM STANGER TAXI RANK LEFT ONTO BALCOMB STREET LEFT INTO R102 RIGHT INTO R74 PROCEED TO JOIN N2 NOF PLAZA, PROCEED UNTIL TURN RIGHT TO JOIN TO JOIN R618 RIGHT INTO MTUBATUBA TAXI RANK, DROP OFF AND PICK U THE SAME ROUTE.	RTH FREEWAY PASS MTHUNZINI TOLL
12.21	FROM STANGER TAXI RANK LEFT BALCOMB STREET, TURN RIGHT TO R102 TURN RIGHT INTO NEW GEELERLAND AND I RETURN TO STANGER TYAXI RANK ON THE SAME ROUTE.	
12.22	FROM STANGER TAXI RANK TURN INTO BALCOMB STREET PASSING STANGER POLICE STATION TURN INTO R102 TURN TO NKOBONGO TOWNSHIP DROP OFF AND PICK UP PASSEI RANK ON THE SAME ROUTE.	N RIGHT INTO CEMETERY ROAD PROCEED
12.23	FROM STANGER TAXI RANK TURN RIGHT TO BALCOMB STR STREET PROCEED STANGER PASSING POLICE STATION JO CROSSING AND TURN RIGHT INTO NTSHAWINI AREA THEN I AND PICK PASSENGERS AND RETURN TO STANGER TAXI R	IN R102 TURN RIGHT AT GLEDOW LEFT AT MAGANGA COTTAGE TO DROP
12.24	FROM STANGER TAXI RANK TURN INTO BALCOMB STREET LEFT INTO R102 TURN LEFT TO DARNALL ROAD TURN LEFT NYATHIKAZI DROP OFF AND PICK UP PASSENGER AND RET SAME ROUTE	AND PROCEED NYATHIKAZI PROCEED TO
12.25	FROM STANGER TAXI RANK LEFT TO BALCOMB STREET TU RIGHT TO KING SHAKA ROAD PROCEED ALONG DOESBURG AND DROP OFF PASSENGERS AND RETURN TO STANGER T	ROAD TURN LEFT TO SANSOSI PICK UP
12.26	FROM STANGER TAXI RANK TURN INTO BALCOMB STREET PASSING STANGER POLICE STATION TURN INTO R102 INTO SCHOOL ROAD PROCEED TO NKOBONGO TOWNSHIP DROP RETURN TO STANGER TAXI RANK ON THE SAME ROUTE	SHAKASKRAAL CBD TURN RIGHT INTO
12.27	FROM STANGER TAXI RANK TURN LEFT TO BALCOMB STRE TURN RIGHT INTO KING SHAKA, TURN LEFT INTO MAHATMA STREET ALONG SHAKAVILLE, DROP OFF PASSENGER AND I INTO SHAKAVILLE STREET LEFT TO SCHOOL STREET LEFT NOBAMBA RIGHT TO MFECANE AND DROP OFF AND PICK U STANGER TAXI RANK ON THE SAME ROUTE.	GANDI ROAD TURN RIGHT INTO CATO PICK UP TURN LEFT TO BAUHINIA RIGHT TO MDIMA RIGHT TO MAFAVUKE, RIGHT TO
12.28	FROM STANGER TAXI RANK TURN LEFT TO BALCOMB STRE PROCEED AND TURN RIGHT TO JOIN R102 ALONG R102 TUR CROSSOVER N2 FREEWAY INTO SHEFIELD BEACH ROAD PR OFF PASSENGERS PASSING CBD TO BP GARAGE TO SHEFII PASSENGERS AND RETURN TO STANGER TAXI RANK ON TH	RN LEFT SALT ROCK ROAD AND ROCEED SHEFIELD BEACH ROAD DROP ELD BEACH DROP OFF AND PICK UP
12.29	FROM STANGER TAXI RANK TURN INTO BALCOMB STREET PASSING STANGER POLICE STATION TURN INTO R102 TUR SCHOOL TURN LEFT PROCEED TO SHOMBELA TOWNSHIP D RETURN TO STANGER TAXI RANK ON THE SAME ROUTE	N RIGHT TO ZIHLABATHINI PASSING LLOYD
12.30	FROM STANGER TAXI RANK TURN LEFT INTO BALCOMB STF ROAD TURN LEFT INTO R102 PROCEED TURN LEFT BDWOO HLOMENDLINI TOWNSHIP DROP OF AND PICK UP PASSENG ON THE SAME ROUTE.	D ROAD PASS BP GARAGE PROCEED
12.31	FROM STANGER TAXI RANK TURN INTO BALCOMB STREET PROCEED PASSING STANGER POLICE STATION TURN RIGH TOWNSHIP DROP OFF AND PICK UP PASSENGER AND RETU ROUTE.	T R102 PROCEED TUR4 RIGHT TETE
12.32	FROM STANGER TAXI RANK TURN LEFT TO BALCOMB STRE BEFORE PASSING GROUTVILLE HIGH SCHOOL THEN INTO D DROP OFF AND PICK UP PASSENGERS and RETURN TO STA	226 AT THEMBENI ONE (MJOSTY STOP) TO





**REGION: ALL** 

			transport Department: Transport Province of KwaZulu-Natal		GAZETTE LGKZNG44-2016- OCT REGION: ALL
1)	Арр	lication N	lumber: APP0081347	2)	Gazette Number: LGKZNG44-2016-OCT
3)	ID N		A DUBE 15323081 STANGER TAXI OWNERS ASSOCIATION	4)	Applicant Address: P O BOX 4555 KWADUKUZA 4450
5)			nce Holder: NOT APPLICABLE APPLICABLE	6)	Existing Licence Holder Address: NOT APPLICABLE
7)	Тур	e of appl	cation: NEW OPERATING LICENCE	8)	Operating Licence Number: NOTAVAILABLE
9)	Veh	icle Type	: MINIBUS	10)	1 X 12 (SEATED) + 0 (STANDING)
11)	Reg	jion: ILEN	IBE		
12.1	E	Route 1.Stanger to DarnalFrom Stanger taxi rank at the corner of Cato Street and Balcomb Street, turn left into Balcomb Street, turn right into Gledowmill Road, turn left into R102 turn left into D 159 cross railway bridge (pick and drop passengers) proceed and turn right, cross a bridge towards Hullet Sugarmill drop off and pick up passengers at the corner of Nallah and Samardee Road in Darnal.			
12.2		Route 2.Stanger to MandeniFrom Stanger taxi rank at the corner of Cato and Balcomb Street, turn left into Balcomb Street, turn right into Gledowmill Road, turn left to join R102 proceed passing Newgeudeland, Darnal, Zinkwazi, Fort Pearson Tugela, turn left to join D 258 proceed and turn right into P459 proceed and turn left at the set of robots, proceed and turn left into Mandeni taxi rank, drop off passengers and pick up passengers to Stange taxi rank using the same route.			
12.3	Route 3.Stanger to PietermaritzburgFrom Stanger taxi rank right at the corner of Cato and Balcomb Street, turn right into Balcomb Street, turn left into Cato Street, turn right into Mahtma Ghandi Street which becomes Albert Luthuli Street, join R74, pass Maphumulo, pass Kranskop and proceed with R74 proceed and turn left into R33 proceed passing Seven Oak, pass New Hanover proceed with R33 and turn left to Bhambatha Road which becomes Dr Chota Motala Road becoming Church Street turn left to Pietermaritzburg taxi rank (drop off and pick up passengers to Stanger taxi rank using the same route.)				
12.4	i F	Balcomb S nto R66, t pass Hluh Ophondwe	Street , turn right into Gledowmill Road, turn lef urn right into R102 to Mthunzini, pass Mtunzin uwe, pass Mkhuze, turn right into P522/1 pass	t into I i , pas s Jozin R22, p	er of Cato Street and Balcomb Street, turn left into R102 passing Mandini ,Gingindlovu and turn left s Empangeni using R102 join N2 to Mtubatuba ni proceed and turn right into P55/2 proceed to roceed until Manguzi then turn right into Manguzi er taxi rank )
12.5	E i E C t t i	Balcomb S picking up nto Salt R Dolphin Ci Boulevard Compensa traffic circl using Balli police stat nto Stang	Street , turn right into Gledowmill Road, turn rig and dropping off at Etete proceed to Shakask ock Road cross N2 Freeway proceed pass Siz rescent Road ,join Ocean Drive, join Dolphin O Road proceed and turn into taxi stop next to S ation Beach Road , turn left to join Hawkins Ro e and turn left into Ballito business park ( drop to Drive turn left to join N2 proceed turn left to ion, pass Stanger police station join Albert Lut er taxi rank ( drop off and pick up passengers)	ht into raal ra zani sc crescer Spar (d ad, lef off an join Sa huli St	orner of Cato and Balcomb Street, turn left into b R102 pass Ntshawini, Mellville, Groutville start tilway station (pick and drop) proceed and turn left chool, pass Shell garage, pass Salt Rock Hotel join nt proceed and turn right into Compensation Beach drop off and pick up passengers), Return using ft into Ballito Drive pass Caltex garage proceed to a d pick up passengers) Return to Stanger taxi rank alt Rock Road, turn right to join R102 pass Umhlali reet , turn right into Balcomb Street and turn left
12.6	F	RIGHT IN PASSENG LEFT TO (	TO KING SHAKA STREET TURN LEFT INTO SERS PASS KWANYONGO SPAZA SHOP AT	R74 F MAD RE TO	UNDUBE AND DROP OF PASSENGERS TURN EMKHAMBINI STOP AT MADUNDUBE, DROP



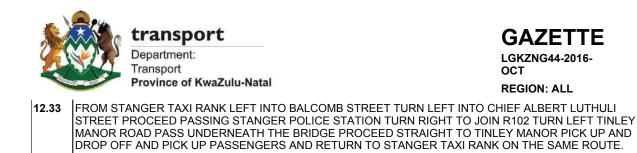
12.15 FROM STANGER TAXI RANK TURN LEFT TO BALCOMB STREET TURN RIGHT INTO GLEDOW MILL ROAD CROSS R102 THEN PROCEED ALONG GLEDOW MILL ROAD PASSING GLEDOW SUGAR MILL DROP OFF PASSENGERS TO GLEDOW MINI MARKET AND DROP OFF AND PICK UP PASSENGERS PROCEED TO GLEDOW MILL MINI MARKET AND DROP OFF AND PICK UP PASSENGERS AND RETURN TO STANGER TAXI RANK IN THE SAME ROUTE.

12.16 FROM STANGER TAXI RANK TURN LEFT INTO BELCOMB STREET TURN LEFT INTO GLEDOW MILL ROUTE, RIGHT INTO KING SHAKA STREET LEFT INTO R74, PROCEED AND TURN LEFT INTO DURBAN STREET INTO GREYTOWN TAXI RANK DROP OFF AND PICK UP PASSENGERS RETURN TO STANGER TAXI RANK ON THE SAME ROUTE.

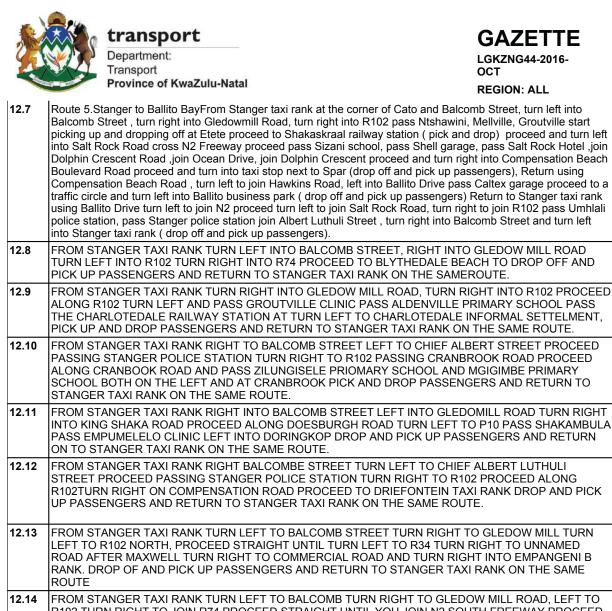
12.17 FROM STANGER TAXI RANK TURN INTO BALCOMB STREET TURN LEFT INTO CHIEF ALBERT STREET PASSING STANGER POLICE STATIONTURN RIGHT TO JOIN R102 PASSING NONHLEVU HIGH SCHOOL AT GROUTVILLE DROP OFF AND PICK UP PASSENGER AND TURN RIGHT TO D393 AT GROUTVILLE DROP OFF AND PICK UP PASSENGERS AND RETURN TO STANGER TAXI RANK ON THE SAME ROUTE
 12.18 FROM STANGER TAXI RANK TURN RIGHT TO BALCOMB STREET AND LEFT TO ALBERT LUTHULI STREET JOIN R102 PROCEED AND TURN RIGHT TO NOKUKHANYA LUTHULI STREET PASS LUTHULI MUSEUM TURN LEFT AT THE T JUNCTION PASS THE GRAVE YARD AT MELANDA TO DROP OF AND

PICK UP PASSENGERS AND RETURN TO STANGER TAXI RANK ON THE SAME ROUTE.

	<b>transport</b> Department:         Transport         Province of KwaZulu-Natal	GAZETTE LGKZNG44-2016- OCT REGION: ALL
12.19	FROM STANGER TAXI RANK RIGHT INTO BALCOMB STREET L INTO KING SHAKA PROCEED INTO DOESBURG ROAD, LEFT IN PICK UP PASSENGERS AND RETURN TO STANGER TAXI RANK	ITO LINDELANI ROAD DROP OFF AND
12.20	FROM STANGER TAXI RANK LEFT ONTO BALCOMB STREET T LEFT INTO R102 RIGHT INTO R74 PROCEED TO JOIN N2 NORT PLAZA, PROCEED UNTIL TURN RIGHT TO JOIN TO JOIN R618 RIGHT INTO MTUBATUBA TAXI RANK, DROP OFF AND PICK UF THE SAME ROUTE.	TH FREEWAY PASS MTHUNZINI TOLL TURN LEFT TO INYATHI ROAD AND TURN
12.21	FROM STANGER TAXI RANK LEFT BALCOMB STREET, TURN R RIGHT TO R102 TURN RIGHT INTO NEW GEELERLAND AND DF RETURN TO STANGER TYAXI RANK ON THE SAME ROUTE.	
12.22	FROM STANGER TAXI RANK TURN INTO BALCOMB STREET TU PASSING STANGER POLICE STATION TURN INTO R102 TURN TO NKOBONGO TOWNSHIP DROP OFF AND PICK UP PASSENG RANK ON THE SAME ROUTE.	RIGHT INTO CEMETERY ROAD PROCEED
12.23	FROM STANGER TAXI RANK TURN RIGHT TO BALCOMB STRE STREET PROCEED STANGER PASSING POLICE STATION JOIN CROSSING AND TURN RIGHT INTO NTSHAWINI AREA THEN LE AND PICK PASSENGERS AND RETURN TO STANGER TAXI RAI	I R102 TURN RIGHT AT GLEDOW EFT AT MAGANGA COTTAGE TO DROP
12.24	FROM STANGER TAXI RANK TURN INTO BALCOMB STREET TU LEFT INTO R102 TURN LEFT TO DARNALL ROAD TURN LEFT A NYATHIKAZI DROP OFF AND PICK UP PASSENGER AND RETU SAME ROUTE	ND PROCEED NYATHIKAZI PROCEED TO
12.25	FROM STANGER TAXI RANK LEFT TO BALCOMB STREET TURI RIGHT TO KING SHAKA ROAD PROCEED ALONG DOESBURG F AND DROP OFF PASSENGERS AND RETURN TO STANGER TA	ROAD TURN LEFT TO SANSOSI PICK UP
12.26	FROM STANGER TAXI RANK TURN INTO BALCOMB STREET TO PASSING STANGER POLICE STATION TURN INTO R102 INTO S SCHOOL ROAD PROCEED TO NKOBONGO TOWNSHIP DROP O RETURN TO STANGER TAXI RANK ON THE SAME ROUTE	SHAKASKRAAL CBD TURN RIGHT INTO
12.27	FROM STANGER TAXI RANK TURN LEFT TO BALCOMB STREE TURN RIGHT INTO KING SHAKA, TURN LEFT INTO MAHATMA ( STREET ALONG SHAKAVILLE, DROP OFF PASSENGER AND PI INTO SHAKAVILLE STREET LEFT TO SCHOOL STREET LEFT TO NOBAMBA RIGHT TO MFECANE AND DROP OFF AND PICK UP STANGER TAXI RANK ON THE SAME ROUTE.	GANDI ROAD TURN RIGHT INTO CATO CK UP TURN LEFT TO BAUHINIA RIGHT O MDIMA RIGHT TO MAFAVUKE, RIGHT TO
12.28	FROM STANGER TAXI RANK TURN LEFT TO BALCOMB STREE PROCEED AND TURN RIGHT TO JOIN R102 ALONG R102 TURN CROSSOVER N2 FREEWAY INTO SHEFIELD BEACH ROAD PRO OFF PASSENGERS PASSING CBD TO BP GARAGE TO SHEFIEL PASSENGERS AND RETURN TO STANGER TAXI RANK ON THE	N LEFT SALT ROCK ROAD AND DCEED SHEFIELD BEACH ROAD DROP LD BEACH DROP OFF AND PICK UP
12.29	FROM STANGER TAXI RANK TURN INTO BALCOMB STREET TU PASSING STANGER POLICE STATION TURN INTO R102 TURN SCHOOL TURN LEFT PROCEED TO SHOMBELA TOWNSHIP DF RETURN TO STANGER TAXI RANK ON THE SAME ROUTE	RIGHT TO ZIHLABATHINI PASSING LLOYD
12.30	FROM STANGER TAXI RANK TURN LEFT INTO BALCOMB STRE ROAD TURN LEFT INTO R102 PROCEED TURN LEFT BDWOOD HLOMENDLINI TOWNSHIP DROP OF AND PICK UP PASSENGE ON THE SAME ROUTE.	ROAD PASS BP GARAGE PROCEED
12.31	FROM STANGER TAXI RANK TURN INTO BALCOMB STREET T PROCEED PASSING STANGER POLICE STATION TURN RIGHT TOWNSHIP DROP OFF AND PICK UP PASSENGER AND RETUR ROUTE.	R102 PROCEED TUR4 RIGHT TETE RN TO STANGER TAXI RANK ON THE SAME
12.32	FROM STANGER TAXI RANK TURN LEFT TO BALCOMB STREE BEFORE PASSING GROUTVILLE HIGH SCHOOL THEN INTO D2 DROP OFF AND PICK UP PASSENGERS and RETURN TO STAN	26 AT THEMBENI ONE (MJOSTY STOP) TO



			transport Department: Transport Province of KwaZulu-Natal			<b>ZETTE</b> G44-2016- N: ALL
1)	Ар	plication N	Number: APP0081349	2)	Gazette Number: LGKZNG44	-2016-OCT
3)	ID	plicant: NAND: 75011 Sociation:		4)	<b>Applicant Address:</b> P O BOX 4555 KWADUKUZA 4450	
5)	Ex ID	isting Lice NO. NOT A	nce Holder: NOT APPLICABLE APPLICABLE	6)	Existing Licence Holder Add NOT APPLICABLE	lress:
7)	Ту	pe of appli	ication: NEW OPERATING LICENCE	8)	Operating Licence Number:	NOTAVAILABLE
9)	Ve	hicle Type	: MINIBUS	10)	1 X 15 (SEATED) + 0 (STAND	ING)
11)	Re	gion: ILEN	1BE			
12.1		Balcomb S and drop p	tanger to DarnalFrom Stanger taxi rank at the Street, turn right into Gledowmill Road, turn left bassengers) proceed and turn right, cross a bri is at the corner of Nallah and Samardee Road	into R dge to	102 turn left into D 159 cross ra wards Hullet Sugarmill drop off	ilway bridge (pick
12.2		Route 2.Stanger to MandeniFrom Stanger taxi rank at the corner of Cato and Balcomb Street, turn left into Balcomb Street, turn right into Gledowmill Road, turn left to join R102 proceed passing Newgeudeland, Darnal, Zinkwazi, Fort Pearson Tugela, turn left to join D 258 proceed and turn right into P459 proceed and turn left at the set of robots, proceed and turn left into Mandeni taxi rank, drop off passengers and pick up passengers to Stanger taxi rank using the same route.				udeland, Darnal, and turn left at the
12.3	Route 3.Stanger to PietermaritzburgFrom Stanger taxi rank right at the corner of Cato and Balcomb Street, turn right into Balcomb Street, turn left into Cato Street, turn right into Mahtma Ghandi Street which becomes Albert Luthuli Street, join R74, pass Maphumulo, pass Kranskop and proceed with R74 proceed and turn left into R33 proceed passing Seven Oak, pass New Hanover proceed with R33 and turn left to Bhambatha Road which becomes Dr Chota Motala Road becoming Church Street turn left to Pietermaritzburg taxi rank (drop off and pick up passengers to Stanger taxi rank using the same route.)			becomes Albert turn left into R33 Road which		
12.4		Balcomb S into R66, t pass Hluhl Ophondwe	tanger to ManguziFrom Stanger taxi rank at th Street , turn right into Gledowmill Road, turn lef urn right into R102 to Mthunzini, pass Mtunzin luwe, pass Mkhuze, turn right into P522/1 pass eni and drop off passengers proceed and join F Drop off and pick up passengers and back to S	it into F i , pas s Jozin R22, pi	R102 passing Mandini ,Gingindl s Empangeni using R102 join N i proceed and turn right into P56 roceed until Manguzi then turn ri	lovu and turn left 2 to Mtubatuba 5/2 proceed to
12.5		Balcomb S picking up into Salt R Dolphin Ci Boulevard Compensa traffic circl using Balli police stat into Stang	tanger to Ballito BayFrom Stanger taxi rank at Street , turn right into Gledowmill Road, turn rig and dropping off at Etete proceed to Shakask ock Road cross N2 Freeway proceed pass Siz rescent Road ,join Ocean Drive, join Dolphin C Road proceed and turn into taxi stop next to S ation Beach Road , turn left to join Hawkins Ro e and turn left into Ballito business park ( drop to Drive turn left to join N2 proceed turn left to ion, pass Stanger police station join Albert Lut er taxi rank ( drop off and pick up passengers)	ht into raal ra zani sc crescer Spar (d ad, lef off an join Sa huli Str	R102 pass Ntshawini, Mellville, ilway station (pick and drop) pr hool, pass Shell garage, pass S nt proceed and turn right into Co rop off and pick up passengers) t into Ballito Drive pass Caltex g d pick up passengers) Return to alt Rock Road, turn right to join f reet, turn right into Balcomb Str	Groutville start roceed and turn left alt Rock Hotel ,join ompensation Beach , Return using arage proceed to a Stanger taxi rank R102 pass Umhlali eet and turn left
12.6		RIGHT IN PASSENG LEFT TO (	ANGER TAXI RANK TURN LEFT INTO BELC TO KING SHAKA STREET TURN LEFT INTO SERS PASS KWANYONGO SPAZA SHOP AT GLENDALE ROAD PASSING NYASENI STOF PICK UP AT RETURN TO STANGER TAXI R	R74 F MAD RE TO	ASS STANGER KEARSENEY, UNDUBE AND DROP OF PASS EMKHAMBINI STOP AT MADU	DROP OFF SENGERS TURN




12.14	FROM STANGER TAXI RANK TURN LEFT TO BALCOMB TURN RIGHT TO GLEDOW MILL ROAD, LEFT TO
	R102 TURN RIGHT TO JOIN R74 PROCEED STRAIGHT UNTIL YOU JOIN N2 SOUTH FREEWAY PROCEED
	AND TURN TO THE FIRST LEFT TURN OFF TURN RIGHT TO D226 AND CROSS OVER N2 FREEWAY,
	TURN TO THE FIRST RIGHT PALM LAND PASSING B&B TO ETHEMBENI TWO DROP OFF AND PICK
	UP PASSENGERS AND RETURN TO STANGER TAXI RANK ON THE SAME ROUTE

- 12.15 FROM STANGER TAXI RANK TURN LEFT TO BALCOMB STREET TURN RIGHT INTO GLEDOW MILL ROAD CROSS R102 THEN PROCEED ALONG GLEDOW MILL ROAD PASSING GLEDOW SUGAR MILL DROP OFF PASSENGERS TO GLEDOW MINI MARKET AND DROP OFF AND PICK UP PASSENGERS PROCEED TO GLEDOW MILL MINI MARKET AND DROP OFF AND PICK UP PASSENGERS AND RETURN TO STANGER TAXI RANK IN THE SAME ROUTE.
- 12.16 FROM STANGER TAXI RANK TURN LEFT INTO BELCOMB STREET TURN LEFT INTO GLEDOW MILL ROUTE, RIGHT INTO KING SHAKA STREET LEFT INTO R74, PROCEED AND TURN LEFT INTO DURBAN STREET INTO GREYTOWN TAXI RANK DROP OFF AND PICK UP PASSENGERS RETURN TO STANGER TAXI RANK ON THE SAME ROUTE.
- 12.17 FROM STANGER TAXI RANK TURN INTO BALCOMB STREET TURN LEFT INTO CHIEF ALBERT STREET PASSING STANGER POLICE STATIONTURN RIGHT TO JOIN R102 PASSING NONHLEVU HIGH SCHOOL AT GROUTVILLE DROP OFF AND PICK UP PASSENGER AND TURN RIGHT TO D393 AT GROUTVILLE DROP OFF AND PICK UP PASSENGERS AND RETURN TO STANGER TAXI RANK ON THE SAME ROUTE
   12.18 FROM STANGER TAXI RANK TURN RIGHT TO BALCOMB STREET AND LEFT TO ALBERT LUTHULI STREET JOIN R102 PROCEED AND TURN RIGHT TO NOKUKHANYA LUTHULI STREET PASS LUTHULI MUSEUM TURN LEFT AT THE T JUNCTION PASS THE GRAVE YARD AT MELANDA TO DROP OF AND PICK UP PASSENGERS AND RETURN TO STANGER TAXI RANK ON THE SAME ROUTE.

This gazette is also available free online at www.gpwonline.co.za

	<b>transport</b> Department:         Transport         Province of KwaZulu-Natal	GAZETTE LGKZNG44-2016- OCT REGION: ALL
12.19	FROM STANGER TAXI RANK RIGHT INTO BALCOMB STREET INTO KING SHAKA PROCEED INTO DOESBURG ROAD, LEFT PICK UP PASSENGERS AND RETURN TO STANGER TAXI RAN	INTO LINDELANI ROAD DROP OFF AND
12.20	FROM STANGER TAXI RANK LEFT ONTO BALCOMB STREET LEFT INTO R102 RIGHT INTO R74 PROCEED TO JOIN N2 NOR PLAZA, PROCEED UNTIL TURN RIGHT TO JOIN TO JOIN R618 RIGHT INTO MTUBATUBA TAXI RANK, DROP OFF AND PICK U THE SAME ROUTE.	TH FREEWAY PASS MTHUNZINI TOLL
12.21	FROM STANGER TAXI RANK LEFT BALCOMB STREET, TURN RIGHT TO R102 TURN RIGHT INTO NEW GEELERLAND AND D RETURN TO STANGER TYAXI RANK ON THE SAME ROUTE.	
12.22	FROM STANGER TAXI RANK TURN INTO BALCOMB STREET PASSING STANGER POLICE STATION TURN INTO R102 TURN TO NKOBONGO TOWNSHIP DROP OFF AND PICK UP PASSEN RANK ON THE SAME ROUTE.	N RIGHT INTO CEMETERY ROAD PROCEED
12.23	FROM STANGER TAXI RANK TURN RIGHT TO BALCOMB STR STREET PROCEED STANGER PASSING POLICE STATION JOI CROSSING AND TURN RIGHT INTO NTSHAWINI AREA THEN I AND PICK PASSENGERS AND RETURN TO STANGER TAXI R/	IN R102 TURN RIGHT AT GLEDOW LEFT AT MAGANGA COTTAGE TO DROP
12.24	FROM STANGER TAXI RANK TURN INTO BALCOMB STREET LEFT INTO R102 TURN LEFT TO DARNALL ROAD TURN LEFT NYATHIKAZI DROP OFF AND PICK UP PASSENGER AND RET SAME ROUTE	AND PROCEED NYATHIKAZI PROCEED TO
12.25	FROM STANGER TAXI RANK LEFT TO BALCOMB STREET TUR RIGHT TO KING SHAKA ROAD PROCEED ALONG DOESBURG AND DROP OFF PASSENGERS AND RETURN TO STANGER T	ROAD TURN LEFT TO SANSOSI PICK UP
12.26	FROM STANGER TAXI RANK TURN INTO BALCOMB STREET PASSING STANGER POLICE STATION TURN INTO R102 INTO SCHOOL ROAD PROCEED TO NKOBONGO TOWNSHIP DROP RETURN TO STANGER TAXI RANK ON THE SAME ROUTE	SHAKASKRAAL CBD TURN RIGHT INTO
12.27	FROM STANGER TAXI RANK TURN LEFT TO BALCOMB STRE TURN RIGHT INTO KING SHAKA, TURN LEFT INTO MAHATMA STREET ALONG SHAKAVILLE, DROP OFF PASSENGER AND F INTO SHAKAVILLE STREET LEFT TO SCHOOL STREET LEFT NOBAMBA RIGHT TO MFECANE AND DROP OFF AND PICK UI STANGER TAXI RANK ON THE SAME ROUTE.	GANDI ROAD TURN RIGHT INTO CATO PICK UP TURN LEFT TO BAUHINIA RIGHT TO MDIMA RIGHT TO MAFAVUKE, RIGHT TO
12.28	FROM STANGER TAXI RANK TURN LEFT TO BALCOMB STRE PROCEED AND TURN RIGHT TO JOIN R102 ALONG R102 TUR CROSSOVER N2 FREEWAY INTO SHEFIELD BEACH ROAD PF OFF PASSENGERS PASSING CBD TO BP GARAGE TO SHEFIE PASSENGERS AND RETURN TO STANGER TAXI RANK ON TH	RN LEFT SALT ROCK ROAD AND ROCEED SHEFIELD BEACH ROAD DROP ELD BEACH DROP OFF AND PICK UP
12.29	FROM STANGER TAXI RANK TURN INTO BALCOMB STREET PASSING STANGER POLICE STATION TURN INTO R102 TURI SCHOOL TURN LEFT PROCEED TO SHOMBELA TOWNSHIP D RETURN TO STANGER TAXI RANK ON THE SAME ROUTE	N RIGHT TO ZIHLABATHINI PASSING LLOYD
12.30	FROM STANGER TAXI RANK TURN LEFT INTO BALCOMB STF ROAD TURN LEFT INTO R102 PROCEED TURN LEFT BDWOO HLOMENDLINI TOWNSHIP DROP OF AND PICK UP PASSENGI ON THE SAME ROUTE.	D ROAD PASS BP GARAGE PROCEED
12.31	FROM STANGER TAXI RANK TURN INTO BALCOMB STREET PROCEED PASSING STANGER POLICE STATION TURN RIGH TOWNSHIP DROP OFF AND PICK UP PASSENGER AND RETU ROUTE.	T R102 PROCEED TUR4 RIGHT TETE
12.32	FROM STANGER TAXI RANK TURN LEFT TO BALCOMB STRE BEFORE PASSING GROUTVILLE HIGH SCHOOL THEN INTO D DROP OFF AND PICK UP PASSENGERS and RETURN TO STA	226 AT THEMBENI ONE (MJOSTY STOP) TO



		<b>transport</b> Department: Transport <b>Province of KwaZulu-Natal</b>			GAZETTE LGKZNG44-2016- OCT REGION: ALL
1)	Application I	Number: APP0081359	2)	Gazette Number: LG	KZNG44-2016-OCT
3)	Applicant: S ID NO. 81071 Association:		4)	Applicant Address: P.O BOX 3117 NEWCASTLE	
				2940	
5)	Existing Lice ID NO. 42032	ence Holder: MA VILAKAZI 35339088	6)	Existing Licence Hol P O BOX 60832 MADADENI KWA-ZULU NATAL 2951	der Address:
7)	OPERATING		8)		umber: LKNKZN0119231
9)	Vehicle Type	: MINIBUS TAXI	10)	1 X 9-16 (SEATED) +	0 (STANDING)
11)	Region: AMA	JUBA			
12.1	between S Clinic and straight tu Amajuba I intersectio (Mastukus Allen Stree Kirkland S same rout OR Turn right heavy eng via Kardbr straight,tu Street,turr Rank retu	between Section 3 and Riverside Housing at four way stop proceed straight via Methodist Church via Section 1 Clinic and Taxi Rank,turn right at Section 1 Rank proceed straight turn left at KwaMavuso Corner house proceed straight turnleft at Lutheran Church proceed straighr turn right at Embongolweni Church,via BP Garage via Amajuba District Office Ikhwezi Section and via SAPS Station Madadeni at robot turn right to Ingagane intersection,turn right at the robot crossing Ingagane River via Matukusa New Township at Keyway Motors (Mastukusa) robot proceed straight via Railway Station Karbochem,turn left enter Road N11 and turn right into Allen Street to Newcastle,via Arbor Park Town Houses,proceed on Allen Street enter Newcasle,turn left at Kirkland Street,turn right at Voortrekker Street proceed straight across Terminus Street Taxi Rank return with same route to Madadeni Township.			
12.2	ROUTE 1				
	MADADE	NI TO NEWCASTLE			
	From KwaHofina eCanan Section new settlement housing and the riverside proceed straight on road betwee Section 3 and Riverside Housing at four way stop proceed straight via Methodist Church via Section 1 Clinic Taxi Rank, turn right at Section 1 rank proceed straight, turn left at KwaMavuso Corner house proceed straig turn left at Lutheran Church proceed straight, turn right Embongolweni Church, via BP Garage, via Amajuba District Office Ikhwezi Section and via SAPS Station Madadeni at Robot, turn right to Ingagane intersection, tright at the robot crossing Ingagane River via Railway Station Matukusa New Township at Keyway Motors (Matukusa) robot proceed straight via Railway Station Karbochem, turn left enter Road N11 and turn right inter Allen Street to Newcastle, via Arbor Park Town Houses, proceed on Allen Street enter Newcastle, turn left at Kirkland Street, turn right at Voortrekker Street proceed straight across Terminus Street Taxi Rank. Return w the same route to Madadeni Township.			ch via Section 1 Clinic and r house proceed straight, Garage, via Amajuba ngagane intersection, turn p at Keyway Motors d N11 and turn right into Newcastle, turn left at	
	heavy eng robot via k proceed s Kirkland S	at Keyway Motors robot into Albert Wessels R jineering industry. Proceed straight via Engine Kardbro Testing Station, turn right enter Hardwi traight, turn right at BP Garage and Brad lows treet, turn right into Voortrekker Street proceed Taxi Rank. Return with same route to Madade	Garag ick Str Furnis d straig	e. Via Four way stop pr eet, turn left at Kings Ho hers, into Allen Street p ght across Terminus Str	oceed straight, turn right at otel into Harding Street roceed straight, turn left at

12.3



**IROUTE 2** 

## transport

Department: Transport **Province of KwaZulu-Natal** 



REGION: ALL

# From Madadeni Library and Community Hall, turn left via Beer Wholesale, turn right at robot, and proceed via Amajuba College via Magistrate Office.

From Madadeni Library, turn right to Road intersection between Section 2 and 3, turn left via KwaSbali Tavern (between 2 and 3), turn left Methodist Church, proceed via Section 1 Clinic via Khuzani Shopping Centre, proceed straight via BP garage, via Amajuba District Municipality Office, via Ikhwezi Section/Police Station, Turn right at Robot, turn right to Ingagane Road intersection. Turn right at the robot crossing Ingagane River; via Matukusa New Township at Keyway Motors (Matukusa) robot proceed straight via Railway Station Karbochem. Turn left enter Road N11 and right into Allen Street to Newcastle via Arbor Park Town houses, proceed on Allen Street enter Newcastle. Turn left at Kirkland Street, turn right at Voortrekker Street proceed across Terminus Street enter approved Newcastle Taxi Rank. Return with the same route to Madadeni Township.

#### 12.4 ROUTE 3

From Madadeni High School turn right at eMatsheni Amhlophe via eNyokeni Section 3, turn left Vodacom Containers via Bhekukuphiwa Restaurant, left at eHashini Stop via St John Church, turn right towards Shoprite Centre, right at Clinic No.7, via KwaSbali Tavern, turn left at Methodist Church, via Clinic No.1 at Section 1 via Section1, turn left at BP Garage, via Amajuba Municipality Office, via Ikhwezi Section, via Madadeni Police Station, turn right at robot, right at Ingagane intersection Robot, enter Road 0483 from Utrecht, Osizweni to Newcastle, turn right at Keyway Motors to Emabhodi, via Protection Service turn enter right Allen Street at keyway Motors proceed straight, via Railway Station via Karbochem off-ramp turn left enter N11, turn right at Allen Street to Newcastle, proceed on Allen Street, turn left at Kirkland Street, turn right at Voortrekker Street, proceed across Terminus Street enter approved Newcastle Taxi Rank. Return with same route to Madadeni Township. OR

#### ALTERNATE: ROUTE 3

Starting point same as above but at Keyway Motors proceed straight, via Railway Station, via Karbochem offramp, turn left enter N11, Turn right at Allen Street to Newcastle, proceed straight via Arbor Park Suburbs proceed along Terminus Street enter Newcastle approved Taxi Rank. Return same route to Madadeni Township.

#### 12.5 ROUTE 4

From KwaBester (turn off to Iscor), via Hostel, via Egesini, right at road intersection, right at Zenzele T-junction (between 4 and 5), via Wall to Wall shop, via Surgery, via Ezincwadini, via Mazibuye Testing Station, left of right via Amajuba College, via Magistrates Office, via Police Station, turn right at Ingagane Intersection and robot. At Keyway Moors proceed straight via Railway Station, via Karbochem, turn left or enter N11 Road, turn right at Allen Street, via Arbor Park, Police Station/Newcastle High School, turn left at Kirkland Street, turn right at Voortrekker Street proceed across Terminus Street enter approved Newcastle Taxi Rank. Return with same route to Madadeni Township.

From bester Stop T-disjunction (Iscor PTY LTD), turn off. Turn left at eMatsheni Amhlophe proceed straight via Old KZT Depot, via World of Praise Church, turn right at T-junction, turn left at Robot Beer Wholesale, Enter road between Section 2 East and Section 5 West, turn right proceed on road, via Section 5, Amajuba College, Magistrates Office and Police Station proceed to Ingagane T-Junction, turn right to Ingagane intersection. At Kewway Motors (Matukusa) robot proceed straight via Railway Station Karbochem, turn left enter Road 11 and turn right into Allen Street to Newcastle. Via Arbor Park Town houses, proceed on Allen Street enter Newcastle, turn left at Kirkland Street, turn right at Voortrekker Street proceed across Terminus Street enter approved Newcastle Taxi Rank. Return with same route to Madadeni Township.



## transport

Department: Transport **Province of KwaZulu-Natal**  GAZETTE LGKZNG44-2016-OCT

**REGION: ALL** 

12.6	ROUTE 5
	From Zenzele Shopping Centre, turn right at Madadeni Hospital, turn left at Thokoza Shopping Centre, turn right at School for Deaf, turn left Clinic No.5, Section5, via Ntobeko L. P. School, turn left or right Amajuba College, via Magistrate Office, via Police Station, Turn right to Ingagane intersection, turn right at the robot crossing Ingagane River, via Matukusa new Township. At keway Motors (Matukusa) robot turn right at intersection between 5 and 2 towards Beer Wholesale, turn left at robot, proceed. Turn left at Clinic 3 Section 3 via KwaSibali tavern, Turn left at Methodist, via Section I, via Amajuba District Office, via Khuzani Shopping Center, left at BP Garage, via Magistrate via Amajuba District, via Ikhwezi Section, turn right at Madadeni Police Station robot, proceed straight turn right into P483 road to Matukusa new settlement (pick and drop) proceed straight, turn at Keway Motors into Asiphephe Road proceed straight enter Albert Wessels drive to Newcastle Textile Industries offload and load all around Textile Industries or return with same route to Madadeni approved taxi Rank. OR
	Proceed turn left at Clinic 3 Section 3 via KwaSbali Tavern, left at Methodist, via Section 1, via Amajuba District Office, via Khuzani Shopping Center, left at BP Garage via Magistrates Office via Amajuba District via Ikhwezi Section, right at Madadeni Police Station robot, proceed to Newcastle or return with same route to approved Checkers Taxi Rank.
12.7	ROUTE 6
	From Brewery (Sorgum Beer) Town Miles Tavern (KwaMsimango), turn left at Brewery, via Ithala Industrial site at Section 6, turn right across road Moyomuhle Taxi Rank, Turn right at KwaDlamini Corner House between Hospital and Section 6, proceed straight, turn left Zenzele Shopping Center at Section 5, proceed between Section5 and Madadeni Hospital. Turn right at road intersection Short Homes. Via Cripple Centre via Education (Office Circuit Office) road between Section 5 opening veld, via Amajuba Technology Centre, left enter road from old KZT depot, Beer Wholesaler, via Amajuba College, via Magistrate Office proceed straight to Ingagane River, via Matukusa new Township. At Keway Motors (Matukusa) robot proceed straight via Railway Station, Karbochem, turn left enter road N11 and return right into Allen Street to Newcastle, via Arbor Park Town Houses, proceed on Allen Street enter Newcastle, turn left at Kirkland Street, turn right at Voortrekker Street, proceed across Terminus enter approved Newcastle Taxi Rank. Return with same route to Madadeni Township.
12.8	ROUTE 7
	From N Section Taxi Rank KwaNyembe, turn right enter P Section enter road from P1 Stop, via Post Box, turn left at Stafford Clinic or right. Turn right enter M Section. Turn right at road intersection via Dedangifunde High School, turn left Muzikayise Junior Primary, turn right enter L Section straight turn left on road between Section 7 and Section 6 to Madadeni Brewery via Virginia Supermarket, via Madadeni Light Industries, via Binda Hardware Moyomuhle Taxi Rank and Community Centre. At robot turn right enter Main Road P483 from Newcastle to Osizweni, Buffalo flats and Utrecht to Newcastle at Ingagane robot cross-over Ingagane River turn left at Keyway Motors robot into Asiphephe Road enter Albert Wessels Road. Via light and textile Industries eMabhodini to Newcastle via Protection Service turn right Allen Street proceed turn left at Kirkland Street, turn right at Voortrekker Street proceed across Terminus Street, enter approved Newcastle Taxi Rank. Return with same route to Madadeni Township.

	transport         Department:         Transport         Province of KwaZulu-Natal	GAZETTE LGKZNG44-2016- OCT REGION: ALL
12.9	Route 8 From R-Section Taxi Rank R826 House right, enter road be Shop, straight, via Zenzele Shopping Complex, via Madade and via Circuit Office, via Amajuba Technology Centre, turn Magistrates Offices and Madadeni Police Service, turn left a new settlement, at Amatukusa robot, turn right into Asiphep via Emabhodini Textile and Light Industies. ALTERNATIVE ROUTE From Egesini Section 7 R via Khulakahle Creche, via Mceb Primary School, turn left at L Post Office Box, turn left at Ho Zenzele Supermarket, via Madadeni Hospital, turn right at ro Circuit Office, via Amajuba Technology, turn left, enter Sect Office and SAPS Station, proceed straight, via Ikhwezi Stat Wessels Road, via Amabhodini proceed straight, via Protec straight, turn left at Kirkland Street, turn right at Voortrekker Newcastle Approved Taxi Rank and return with same route	ni Hospital, turn right at intersection, via Cripple Centre left enter Section 2, via Amajuba College, via at Ingagane intersection robot Road 483, via Matukusa he Road, proceed straight enter Albert Wessels Road, owolwazi Primary School, turn right at Mcebowolwazi buse L597, turn right at Mazulu High School, turn left at oad intersection, via Cripple Centre, via Education ion 2 road, via Amajuba College, via Magistrates ion, turn right at Asiphephe Road, eneter Albert tion Services, turn right, enetr Allen Street, proceed Street, proceed across Terminal Street, enter
12.10	ROUTE 9 LISTER FARM/SIZANANI SCHOOL Gravel Road, via Sizamokuhle Primary, via Family Pack Sto River/Buthelezi Shop 1087, Via Hloniphani Rest on the righ turn left at Mkhulukhulu Store, turn right at Kusakusa/Some Ekuphakameni Store, turn left at Lokothwayo Brick Blocks, Madoda Butchery and Café Enterprise, turn right at Madado Light Textile Industries, via Binda Building Material Supply S Centre. At robot turn right enter main road from Newcastle robot to the next robot via Keyway Motors, return right to Al Karbochem off-ramp, turn left enter N11 about 1 kilometer o into Town (Allen Street) turn left at Kirkland Street, turn righ Rank.	t, enter P 1 Section (MTN Arial) Buhlebomshado Shop, thing XM Section, via Eyakho Complex go straight via turn right at Ekhamduze Liquor Store L Section, via eni Brewery via Virginia Supermarket, via Madadeni Store, straight Moyomuhle Taxi Rank via Community to Osizweni Utrecht- straight across Ingagane River bert Wessels Drive or straight, via Railway Station drive turn right into Allen Street, via Arbor Park straight
12.11	ROUTE 10 JOBSTOWN / EMASONDEZA ROUTE From Kwadanisa stop Jobgstown, turn right on Road D1333 Isikhalisezwe S. Primary School, proceed across Theku Riv Madadeni, turn right at Iscor Hostel, via Iscor Hostel (Ingqa Amhlophe, turn right at corner house KwaMdlalose proceed approved Taxi Rank off-load and return with same route to ALTERNAIVE ROUTE From KwaMdlalose corner house proceed straight via Ched at road intersection proceed straight via KwaSibali turn left. Taxi Rank via Ekhuzani, via Embongolweni, via BP Garage the robot turn left proceed straight enter Magistrate and We route to Madadeni Checkers.	ver, via Maskraal proceed straight, enter Section yi Hostel) proceed straight turn left at eMatsheni I straight turn left Shoprite Checkers enter Checkers Masondeza. Exers Shopping Center, via Section 3 Clinic, turn right at Methodist Church proceed straight via Section 1 , via Ikhwezi Section, via Madadeni Police Station at

	X		<b>transport</b> Department: Transport <b>Province of KwaZulu-Natal</b>		GAZETTE LGKZNG44-2016- OCT REGION: ALL
1	2.12	ROUTE 1	1		
		SIBHASH	A (KILBARCHAN)		
			d turn right at Allen Street.	Terminus Street, Turn right at Voortrekker	r Street, turn left at Kirkland
		Provincial right to Inc same rout Street via	Hospital Newcastle Prison turr dian Village return same route a te turn left into Ingagane Road, Old PowerStation. Proceed str	Terminus Street, turn left at Sutherland St right into Allen Street, proceed turn right across N11, left into Kilbarchen Village, tu turn left to Kilbarchen Golf Club return sa aight into Ingagane Township; turn left into urn with same route to Madadeni.	intoN11 Ladysmith Road, turn rn left at 4th Avenue return me route turn left, at Buthelezi
		From New Street, pro at Hospita P483 Roa Point Cerr	oceed straight turn left at Suthe I Street proceed straight turn ri d to Madadeni, Osizweni and L	ss Terminus Street, turn left at Voortrekke rland Street via Pick 'N Pay Shopping cen ght Allen Street via Arbor Park Suburb, tu Jtrecht, turn right Karbochem via Karboch ezibuhle Settlement (known as Empongp	nter via Technikon SA. Turn left rn left enter N11 turn right into em proceed straight via Roy
		1	TIVE TO ROUTE 11 to Ballangeigch and return and	turn left toVezibuhle	
1	2.13	ROUTE 12	2		
		FROM MA	ADADENI TO OSIZWENI TOW	NSHIP	
		right at BF Church. S KwaMabo turn left at Proceed s 6 and Mac and section left at the Empangen Xolani Hig Centre, pr S.A.P.S. S Homes Ho at Depot. or right at Kw Proceed S	Garage; proceed straight via l ections 1 proceed straight at fo ya. Via eHashini stop. Via St H Clinic, and proceed via Madac traight, at Zenzele Shopping C dadeni Hospital, turn left at Ama on7), via Madoda Shopping En robot enter road to Osizweni ar ni, turn left enter Osizweni Tow yh School. Turn right at KwaMa oceed straight, turn right at roa Station, turn left proceed straigh busing, turn right at Matshekets On the third road from Khuzani va Vilakazi corner house, via 5	ship, turn left enter road between Section mbongolweni Church, via Khuzani Shopp ur way stop on road between riverside ho ohn Church, turn right at Checkers Shopp leni Library, via Beer Wholesale Deport, v enter, turn right and turn left via Madaden azulu High School, turn right at road inters terprise, turn right at Madadeni Brewery v nd Utrecht via nine mile stop, via Blaaubos nship (South), proceed straight via Qhubir shu stop. Turn left at Mphazima Restaura d intersection via Osizweni Business are, t to Top Tank, turn left KwaMbhoko (Sand heni Section, via Kwa Bob Shopping Cen Shopping Centre, turn right via KwaMakh Star Centre and Fire Station Osizweni, tur ural area) via Millenium Cash Store.Empo	bing Centre via Methodist buses and Section 3 turn right at bing Center via Clinic Section 3, ria Mazibuye Testing Station. i Hospital road between Section section (road between Section 6 ria Moyomuhle Taxi Rank, turn sch area, turn right at mfundo S. P. School and via int and Hlanganani Shopping via Post Office (Osizweni) and d Supply Deport) via Long tre, and Maskophasini, turn left nanya Shopping Center, turn rn right at T.V. Liquor Store.



## transport

Department: Transport Province of KwaZulu-Natal



**REGION: ALL** 

12.14	ROUTE 13
	IMPONDO/BAHLOKAZI From Newcastle approved Taxi Rank, turn right at Terminus street, turn left at Gurtherland Street, turn right at Scotts Street, via Pick'n Pay Shopping Centre, proceed straight via Capricorna Hotel, enter Boundary Street at Lenoxton Township, proceed via Caltex Garage (Petrol), via Richview Civic Hall, via Bab's Scrap yard, via Ncandu Combined School, turn left at Chemsford Road, via Farmers Association Auction Sale, turn right to Road D502 to Ekuseni Youth Development Centre, enter Chempsford Road, proceed straight. At Chempsford Dam, turn right into Road R621 to Bahlokazi High School. Return with the same Road R621 from Haigh School via Chemsford Water Works. Return with the same route from Gijima School R621, turn right at Chelmsford Dam. Return with the same route to Newcastle approved Taxi Rank.
12.15	ROUTE 14
	MADADENI TO NEWCASTLE
	From P1 Section 7(P) proceed straight to Kwamakhulukhulu Supermarket, turn left at the corner proceed straight, turn right Engulubeni or Kusakusa enter M-Section 7, via Eyakho Shopping Complex proceed straight via Ekhamduze Store, turn left at Lokothwayo Brick & Tile Supply, turn right at EkhamduzeLiquor Store enter L Section proceed, straight turn right, at intersection, enter road between Section 7 (L0 and Section 6, turn left proceed straight, via Amazulu High School, turn left at Eyethu Motors Spares. Proceed straight on road between Madadeni Hospital and Section 6, turn left at Zenzele Shopping Centre enter road between Section 5 Madadeni Hospital, proceed straight turn right enter road Section 5 and open veld, via Cripple Centre, via Circuit Office, via Amajuba Technology Centre proceed straight turn left, via Amajuba College, via Magistrates Office, via Madadeni Police Station proceed straight across robot, turn right on P483 road, to Newcastle, via Matukusa new settlement, turn right Keyway robot enter Asiphephe road proceed straight enter Albert Wessels Drive, via Emabhodini proceed straight via Engine Garage, proceed straight across 4 Way stop turn right at robot into Faraday Street, via Kadbro Vehicle Testing enter Hardwick Street, turn or proceed straight, iur left. Allen Street proceed straight, turn left Kings Hotel enter Harding Street proceed straight Terminus enter approved Newcastle Taxi rank. Return same route to P1 Section7.
12.16	ROUTE 15
	FROM NEWCASTLE TAXI RANK AND FROM MADADENI SECTION 6 TO VRYHEID
	From Newcastle Taxi Rank in Newcastle proceed straight across Terminus Street, into Voortkrekker Street, turn left at Kirkland street, turn right at Allan Street (Main Street) proceed straight via Arbor Park Suburbs, turn left enter N11 Road proceed straight, turn right into P483 proceed straight turn left at Cavan robot to (pick up point) Section 6 return the same road to Cavan robot, turn left at Robot, enter P483 road, via Osizweni to Utrecht, turn right at Utrecht road intersection enter R34 road proceed.
12.17	ROUTE 20
	MADADENI SHOPPING CENTRE TO ALL SECTIONS
	From Madadeni Shoprite Shopping Centre to all Sections within Madadeni Township. Pick and drop to and from and turn to Madadeni Shoprite Shopping Centre.

X		<b>transport</b> Department: Transport Province of KwaZulu-Natal		GAZETTE LGKZNG44-2016- OCT REGION: ALL
12.18	ROUTE 2	I		
	From Taxi Street, pro Aquamarir Victoria Ro	ceed straight turn right at Drake ne Drive, turn right into Amethys bad proceed straight via Amajub	LE TOWNLANDS left at Voortrekker Street turn left into Kir ensburg Drive proceed straight, via Monte t Road proceed straight turn right at Dral a Lodge, Checkers Shopping Centre, tur me route to Newcastle Taxi Rank.	e Vista, turn left into kensburg Drive, turn left into
12.19	ROUTE 26 FROM MA	3 DADENI TO SECTION 6 IN NE	WCASTLE TO NONGOMA	
	Osizweni t School, tu Vryheid or straight via	o Utrecht, turn right at Utrecht F m left at Blood River enter R33 n reaching R34 road proceed str a Driefontein, via Coronation, tu Town proceed straight enter No	t to Cavan Farm robot, turn left road inte Road intersection enter R34 road proceed and R34 to Vryheid proceed straight at c aight via Bhekuzulu Township enter R69 n right enter R618 road via Ngome Fore ngoma Taxi Rank, return same route to	d straight via Nhlazadelo ross roads before reaching road Louwsburg, proceed st, via Benedict Hospital to
12.20	ROUTE 42 FROM NE	2 WCASTLE TO NORMANDIEN		
			inus Street turn left with Sutherland Stree pick and drop returning using same route	
12.21	ROUTE 43 FROM NE	3 WCASTLE TO UTRECHT		
	turn left to		r Street turn left to 34 Kirkland Street and tht Road and turn left to Utrecht into App	
12.22	ROUTE 48 FROM NE	5 WCASTLE TO DUNDEE		
	Kirkland S enter proc	treet, turn right enter Allen Stree	eed across Terminus Street, enter Voort et, proceed turn left to N11 proceed straig n left to Dundee enter Landman Street tu astle.	pht turn left to R621 via NDH
12.23	ROUTE 44 FROM NE	4 WCASTLE TO QWAQWA		
	turn left to		ekker and turn left 34 Kirkland Street and on the Gravel Road R722 and turn right F return using the same route.	

## **CONTINUES ON PAGE 130 - PART 2**

This gazette is also available free online at www.gpwonline.co.za



KwaZulu-Natal Province KwaZulu-Natal Provinsie

ISIFUNDAZWE SAKWAZULU-NATALI

## Provincial Gazette • Provinsiale Koerant • Igazethi Yesifundazwe


(Registered at the post office as a newspaper) • (As 'n nuusblad by die poskantoor geregistreer) (Irejistiwee njengephephandaba eposihhovisi)

### PIETERMARITZBURG

Vol. 10

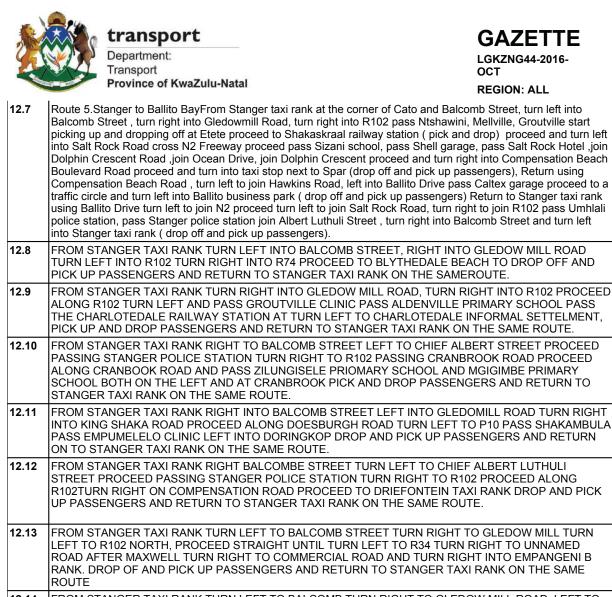
10 NOVEMBER 2016 10 NOVEMBER 2016 10 KULWEZI 2016 No. 1753

Part 2 of 4




		<b>transport</b> Department: Transport Province of KwaZulu-Natal		GAZETTE LGKZNG44-2016- OCT REGION: ALL
1)	Application N	lumber: APP0081376	2)	Gazette Number: LGKZNG44-2016-OCT
3)	(PTY) LTD ID NO. 20150	THABANI TRAVEL TOURS AND CAR HIRE 4296107 NOT AVAILABLE	4)	Applicant Address: PO BOX 8484 EMPANGENI RAIL 3380
5)	Existing Lice ID NO. NOT A	nce Holder: NOT APPLICABLE APPLICABLE	6)	Existing Licence Holder Address: NOT APPLICABLE
7)	Type of appli	cation: NEW OPERATING LICENCE	8)	Operating Licence Number: NOTAVAILABLE
9)	Vehicle Type	: BUS	10)	1 X 36+ (SEATED) + 0 (STANDING)
11)	Region: UTH	UNGULU		
12.1	FROM EM	PANGENI TRAVEL WITHIN DIFFERENT PO	INTS	N THE PROVINCE OF KWAZULU-NATAL

			<b>transport</b> Department: Transport Province of KwaZulu-Natal			GAZETTE LGKZNG44-2016- OCT REGION: ALL
1)	Ар	plication N	Number: APP0081390	2)	Gazette Number: LG	KZNG44-2016-OCT
3)	١D	NO. 75010	UMISANI MHLONGO 195500088 STANGER TAXI OWNERS ASSOCIATION	4)	Applicant Address: P.O. BOX 4555 KWADUKUZA KWA-ZULU NATAL 4450	
5)			ence Holder: NOT APPLICABLE APPLICABLE	6)	Existing Licence Hol NOT APPLICABLE	der Address:
7)	Ту	pe of appl	ication: NEW OPERATING LICENCE	8)	Operating Licence N	umber: NOTAVAILABLE
9)	Ve	hicle Type	: MINIBUS	10)	1 X 22 (SEATED) + 0	(STANDING)
11)	Re	gion: ILEN	1BE			
12.1	.1 Route 1.Stanger to DarnalFrom Stanger taxi rank at the corner of Cato Street and Balcomb Street, turn left into Balcomb Street, turn right into Gledowmill Road, turn left into R102 turn left into D 159 cross railway bridge (pick and drop passengers) proceed and turn right, cross a bridge towards Hullet Sugarmill drop off and pick up passengers at the corner of Nallah and Samardee Road in Darnal.					cross railway bridge (pick
12.2	2 Route 2.Stanger to MandeniFrom Stanger taxi rank at the corner of Cato and Balcomb Street, turn left into Balcomb Street, turn right into Gledowmill Road, turn left to join R102 proceed passing Newgeudeland, Darnal, Zinkwazi, Fort Pearson Tugela, turn left to join D 258 proceed and turn right into P459 proceed and turn left at the set of robots, proceed and turn left into Mandeni taxi rank, drop off passengers and pick up passengers to Stanger taxi rank using the same route.					
12.3	•	Route 3.Stanger to PietermaritzburgFrom Stanger taxi rank right at the corner of Cato and Balcomb Street, turn right into Balcomb Street, turn left into Cato Street, turn right into Mahtma Ghandi Street which becomes Albert Luthuli Street, join R74, pass Maphumulo, pass Kranskop and proceed with R74 proceed and turn left into R33 proceed passing Seven Oak, pass New Hanover proceed with R33 and turn left to Bhambatha Road which becomes Dr Chota Motala Road becoming Church Street turn left to Pietermaritzburg taxi rank (drop off and pick up passengers to Stanger taxi rank using the same route.)				
12.4	ļ	Route 4.Stanger to ManguziFrom Stanger taxi rank at the corner of Cato Street and Balcomb Street, turn left into Balcomb Street, turn right into Gledowmill Road, turn left into R102 passing Mandini ,Gingindlovu and turn left into R66, turn right into R102 to Mthunzini, pass Mtunzini , pass Empangeni using R102 join N2 to Mtubatuba pass Hluhluwe, pass Mkhuze, turn right into P522/1 pass Jozini proceed and turn right into P55/2 proceed to Ophondweni and drop off passengers proceed and join R22, proceed until Manguzi then turn right into Manguzi taxi rank( Drop off and pick up passengers and back to Stanger taxi rank )				
12.5	Balcomb Street, turn right into Gledowmill Road, turn right into R102 pass Ntshawini, Mellville, Groutville start picking up and dropping off at Etete proceed to Shakaskraal railway station ( pick and drop) proceed and turn left into Salt Rock Road cross N2 Freeway proceed pass Sizani school, pass Shell garage, pass Salt Rock Hotel ,join Dolphin Crescent Road ,join Ocean Drive, join Dolphin Crescent proceed and turn right into Compensation Beach Boulevard Road proceed and turn into taxi stop next to Spar (drop off and pick up passengers), Return using Compensation Beach Road , turn left to join Hawkins Road, left into Ballito Drive pass Caltex garage proceed to a traffic circle and turn left into Ballito business park ( drop off and pick up passengers) Return to Stanger taxi rank using Ballito Drive turn left to join N2 proceed turn left to join Salt Rock Road, turn right to join R102 pass Umhlali police station, pass Stanger police station join Albert Luthuli Street , turn right into Balcomb Street and turn left into Stanger taxi rank ( drop off and pick up passengers).					
12.6	5	FROM STANGER TAXI RANK TURN LEFT INTO BELCOMB STREET TURN LEFT TO GLEDOW MILL TURN RIGHT INTO KING SHAKA STREET TURN LEFT INTO R74 PASS STANGER KEARSENEY, DROP OFF PASSENGERS PASS KWANYONGO SPAZA SHOP AT MADUNDUBE AND DROP OF PASSENGERS TURN LEFT TO GLENDALE ROAD PASSING NYASENI STORE TO EMKHAMBINI STOP AT MADUNDUBE, DROP OFF AND PICK UP AT RETURN TO STANGER TAXI RANK ON THE SAME ROUTE.				



- 12.14 FROM STANGER TAXI RANK TURN LEFT TO BALCOMB TURN RIGHT TO GLEDOW MILL ROAD, LEFT TO R102 TURN RIGHT TO JOIN R74 PROCEED STRAIGHT UNTIL YOU JOIN N2 SOUTH FREEWAY PROCEED AND TURN TO THE FIRST LEFT TURN OFF TURN RIGHT TO D226 AND CROSS OVER N2 FREEWAY, TURN TO THE FIRST RIGHT PALM LAND PASSING B&B TO ETHEMBENI TWO DROP OFF AND PICK UP PASSENGERS AND RETURN TO STANGER TAXI RANK ON THE SAME ROUTE
- 12.15 FROM STANGER TAXI RANK TURN LEFT TO BALCOMB STREET TURN RIGHT INTO GLEDOW MILL ROAD CROSS R102 THEN PROCEED ALONG GLEDOW MILL ROAD PASSING GLEDOW SUGAR MILL DROP OFF PASSENGERS TO GLEDOW MINI MARKET AND DROP OFF AND PICK UP PASSENGERS PROCEED TO GLEDOW MILL MINI MARKET AND DROP OFF AND PICK UP PASSENGERS AND RETURN TO STANGER TAXI RANK IN THE SAME ROUTE.
- 12.16 FROM STANGER TAXI RANK TURN LEFT INTO BELCOMB STREET TURN LEFT INTO GLEDOW MILL ROUTE, RIGHT INTO KING SHAKA STREET LEFT INTO R74, PROCEED AND TURN LEFT INTO DURBAN STREET INTO GREYTOWN TAXI RANK DROP OFF AND PICK UP PASSENGERS RETURN TO STANGER TAXI RANK ON THE SAME ROUTE.
- 12.17 FROM STANGER TAXI RANK TURN INTO BALCOMB STREET TURN LEFT INTO CHIEF ALBERT STREET PASSING STANGER POLICE STATIONTURN RIGHT TO JOIN R102 PASSING NONHLEVU HIGH SCHOOL AT GROUTVILLE DROP OFF AND PICK UP PASSENGER AND TURN RIGHT TO D393 AT GROUTVILLE DROP OFF AND PICK UP PASSENGERS AND RETURN TO STANGER TAXI RANK ON THE SAME ROUTE
   12.18 FROM STANGER TAXI RANK TURN RIGHT TO BALCOMB STREET AND LEFT TO ALBERT LUTHULI STREET JOIN R102 PROCEED AND TURN RIGHT TO NOKUKHANYA LUTHULI STREET PASS LUTHULI MUSEUM TURN LEFT AT THE T JUNCTION PASS THE GRAVE YARD AT MELANDA TO DROP OF AND PICK UP PASSENGERS AND RETURN TO STANGER TAXI RANK ON THE SAME ROUTE.

	<b>transport</b> Department:         Transport         Province of KwaZulu-Natal	GAZETTE LGKZNG44-2016- OCT REGION: ALL
12.19	FROM STANGER TAXI RANK RIGHT INTO BALCOMB STREET INTO KING SHAKA PROCEED INTO DOESBURG ROAD, LEFT I PICK UP PASSENGERS AND RETURN TO STANGER TAXI RAN	NTO LINDELANI ROAD DROP OFF AND
12.20	FROM STANGER TAXI RANK LEFT ONTO BALCOMB STREET LEFT INTO R102 RIGHT INTO R74 PROCEED TO JOIN N2 NOR PLAZA, PROCEED UNTIL TURN RIGHT TO JOIN TO JOIN R618 RIGHT INTO MTUBATUBA TAXI RANK, DROP OFF AND PICK U THE SAME ROUTE.	TH FREEWAY PASS MTHUNZINI TOLL TURN LEFT TO INYATHI ROAD AND TURN
12.21	FROM STANGER TAXI RANK LEFT BALCOMB STREET, TURN RIGHT TO R102 TURN RIGHT INTO NEW GEELERLAND AND D RETURN TO STANGER TYAXI RANK ON THE SAME ROUTE.	
12.22	FROM STANGER TAXI RANK TURN INTO BALCOMB STREET T PASSING STANGER POLICE STATION TURN INTO R102 TURN TO NKOBONGO TOWNSHIP DROP OFF AND PICK UP PASSEN RANK ON THE SAME ROUTE.	RIGHT INTO CEMETERY ROAD PROCEED
12.23	FROM STANGER TAXI RANK TURN RIGHT TO BALCOMB STRI STREET PROCEED STANGER PASSING POLICE STATION JOI CROSSING AND TURN RIGHT INTO NTSHAWINI AREA THEN L AND PICK PASSENGERS AND RETURN TO STANGER TAXI RA	N R102 TURN RIGHT AT GLEDOW LEFT AT MAGANGA COTTAGE TO DROP
12.24	FROM STANGER TAXI RANK TURN INTO BALCOMB STREET LEFT INTO R102 TURN LEFT TO DARNALL ROAD TURN LEFT NYATHIKAZI DROP OFF AND PICK UP PASSENGER AND RET SAME ROUTE	AND PROCEED NYATHIKAZI PROCEED TO
12.25	FROM STANGER TAXI RANK LEFT TO BALCOMB STREET TUP RIGHT TO KING SHAKA ROAD PROCEED ALONG DOESBURG AND DROP OFF PASSENGERS AND RETURN TO STANGER T	ROAD TURN LEFT TO SANSOSI PICK UP
12.26	FROM STANGER TAXI RANK TURN INTO BALCOMB STREET PASSING STANGER POLICE STATION TURN INTO R102 INTO SCHOOL ROAD PROCEED TO NKOBONGO TOWNSHIP DROP RETURN TO STANGER TAXI RANK ON THE SAME ROUTE	SHAKASKRAAL CBD TURN RIGHT INTO
12.27	FROM STANGER TAXI RANK TURN LEFT TO BALCOMB STRE TURN RIGHT INTO KING SHAKA, TURN LEFT INTO MAHATMA STREET ALONG SHAKAVILLE, DROP OFF PASSENGER AND F INTO SHAKAVILLE STREET LEFT TO SCHOOL STREET LEFT NOBAMBA RIGHT TO MFECANE AND DROP OFF AND PICK UF STANGER TAXI RANK ON THE SAME ROUTE.	GANDI ROAD TURN RIGHT INTO CATO PICK UP TURN LEFT TO BAUHINIA RIGHT TO MDIMA RIGHT TO MAFAVUKE, RIGHT TO
12.28	FROM STANGER TAXI RANK TURN LEFT TO BALCOMB STREE PROCEED AND TURN RIGHT TO JOIN R102 ALONG R102 TUR CROSSOVER N2 FREEWAY INTO SHEFIELD BEACH ROAD PR OFF PASSENGERS PASSING CBD TO BP GARAGE TO SHEFIE PASSENGERS AND RETURN TO STANGER TAXI RANK ON TH	IN LEFT SALT ROCK ROAD AND ROCEED SHEFIELD BEACH ROAD DROP ELD BEACH DROP OFF AND PICK UP
12.29	FROM STANGER TAXI RANK TURN INTO BALCOMB STREET T PASSING STANGER POLICE STATION TURN INTO R102 TURI SCHOOL TURN LEFT PROCEED TO SHOMBELA TOWNSHIP D RETURN TO STANGER TAXI RANK ON THE SAME ROUTE	N RIGHT TO ZIHLABATHINI PASSING LLOYD
12.30	FROM STANGER TAXI RANK TURN LEFT INTO BALCOMB STR ROAD TURN LEFT INTO R102 PROCEED TURN LEFT BDWOOD HLOMENDLINI TOWNSHIP DROP OF AND PICK UP PASSENGI ON THE SAME ROUTE.	D ROAD PASS BP GARAGE PROCEED
12.31	FROM STANGER TAXI RANK TURN INTO BALCOMB STREET PROCEED PASSING STANGER POLICE STATION TURN RIGH TOWNSHIP DROP OFF AND PICK UP PASSENGER AND RETU ROUTE.	T R102 PROCEED TUR4 RIGHT TETE
12.32	FROM STANGER TAXI RANK TURN LEFT TO BALCOMB STRE BEFORE PASSING GROUTVILLE HIGH SCHOOL THEN INTO D DROP OFF AND PICK UP PASSENGERS and RETURN TO STA	226 AT THEMBENI ONE (MJOSTY STOP) TO



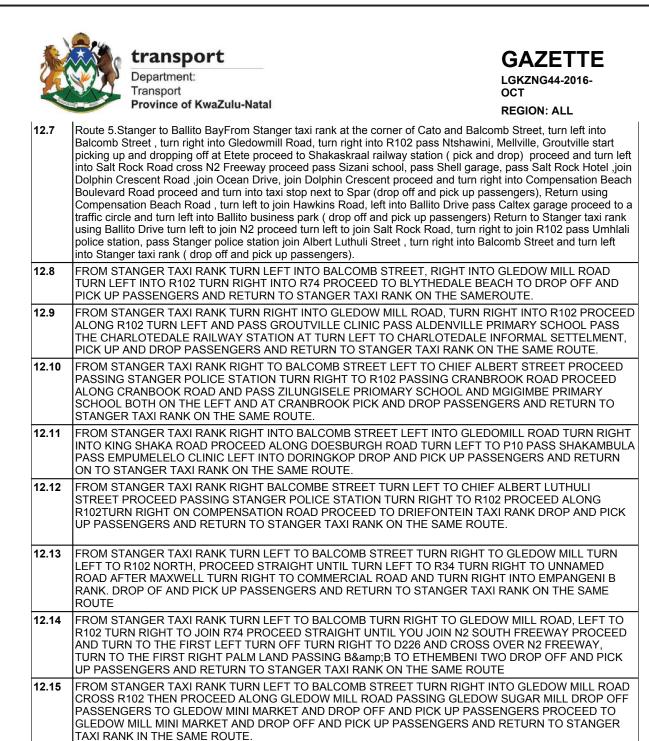
		transport Department: Transport Province of KwaZulu-Natal		GAZETTE LGKZNG44-2016- OCT REGION: ALL	
1)	Application	Number: APP0081392	2)	Gazette Number: LGKZNG44-2016-OCT	
3)	Applicant: V ID NO. 58123 Association:		4)	Applicant Address: P O BOX 4555 KWADUKUZA KWA ZULU-NATAL	
5)		ence Holder: NOT APPLICABLE APPLICABLE	6)	4450 <b>Existing Licence Holder Address:</b> NOT APPLICABLE	
7)	Type of appl	ication: NEW OPERATING LICENCE	8)	Operating Licence Number: NOTAVAILABLE	
9)	Vehicle Type	e: MINIBUS	10)	1 X 15 (SEATED) + 0 (STANDING)	
11)	Region: ILEN	ИВЕ			
12.1	2.1 Route 1.Stanger to DarnalFrom Stanger taxi rank at the corner of Cato Street and Balcomb Street, turn left into Balcomb Street, turn right into Gledowmill Road, turn left into R102 turn left into D 159 cross railway bridge (pick and drop passengers) proceed and turn right, cross a bridge towards Hullet Sugarmill drop off and pick up passengers at the corner of Nallah and Samardee Road in Darnal.				
12.2	Route 2.Stanger to MandeniFrom Stanger taxi rank at the corner of Cato and Balcomb Street, turn left into Balcomb Street, turn right into Gledowmill Road, turn left to join R102 proceed passing Newgeudeland, Darnal, Zinkwazi, Fort Pearson Tugela, turn left to join D 258 proceed and turn right into P459 proceed and turn left at the set of robots, proceed and turn left into Mandeni taxi rank, drop off passengers and pick up passengers to Stanger taxi rank using the same route.				
12.3	Route 3.Stanger to PietermaritzburgFrom Stanger taxi rank right at the corner of Cato and Balcomb Street, turn right into Balcomb Street, turn left into Cato Street, turn right into Mahtma Ghandi Street which becomes Albert Luthuli Street, join R74, pass Maphumulo, pass Kranskop and proceed with R74 proceed and turn left into R33 proceed passing Seven Oak, pass New Hanover proceed with R33 and turn left to Bhambatha Road which becomes Dr Chota Motala Road becoming Church Street turn left to Pietermaritzburg taxi rank (drop off and pick up passengers to Stanger taxi rank using the same route.)				
12.4	Route 4.Stanger to ManguziFrom Stanger taxi rank at the corner of Cato Street and Balcomb Street, turn left into Balcomb Street, turn right into Gledowmill Road, turn left into R102 passing Mandini ,Gingindlovu and turn left into R66, turn right into R102 to Mthunzini, pass Mtunzini , pass Empangeni using R102 join N2 to Mtubatuba pass Hluhluwe, pass Mkhuze, turn right into P522/1 pass Jozini proceed and turn right into P55/2 proceed to Ophondweni and drop off passengers proceed and join R22, proceed until Manguzi then turn right into Manguzi taxi rank( Drop off and pick up passengers and back to Stanger taxi rank )				
12.5	Route 5.Stanger to Ballito BayFrom Stanger taxi rank at the corner of Cato and Balcomb Street, turn left into Balcomb Street, turn right into Gledowmill Road, turn right into R102 pass Ntshawini, Mellville, Groutville start picking up and dropping off at Etete proceed to Shakaskraal railway station (pick and drop) proceed and turn left into Salt Rock Road cross N2 Freeway proceed pass Sizani school, pass Shell garage, pass Salt Rock Hotel, join Dolphin Crescent Road, join Ocean Drive, join Dolphin Crescent proceed and turn right into Compensation Beach Boulevard Road proceed and turn into taxi stop next to Spar (drop off and pick up passengers), Return using Compensation Beach Road, turn left to join Hawkins Road, left into Ballito Drive pass Caltex garage proceed to a traffic circle and turn left into Ballito business park ( drop off and pick up passengers) Return to Stanger taxi rank using Ballito Drive turn left to join N2 proceed turn left to join Salt Rock Road, turn right to join R102 pass Umhlali police station, pass Stanger police station join Albert Luthuli Street, turn right into Balcomb Street and turn left into Stanger taxi rank ( drop off and pick up passengers).				
12.6					

12.16

12.17

12.18

TAXI RANK ON THE SAME ROUTE.



FROM STANGER TAXI RANK TURN LEFT INTO BELCOMB STREET TURN LEFT INTO GLEDOW MILL ROUTE, RIGHT INTO KING SHAKA STREET LEFT INTO R74, PROCEED AND TURN LEFT INTO DURBAN STREET INTO GREYTOWN TAXI RANK DROP OFF AND PICK UP PASSENGERS RETURN TO STANGER

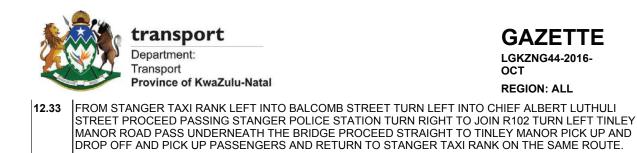
FROM STANGER TAXI RANK TURN INTO BALCOMB STREET TURN LEFT INTO CHIEF ALBERT STREET

PASSING STANGER POLICE STATIONTURN RIGHT TO JOIN R102 PASSING NONHLEVU HIGH SCHOOL AT GROUTVILLE DROP OFF AND PICK UP PASSENGER AND TURN RIGHT TO D393 AT GROUTVILLE DROP OFF AND PICK UP PASSENGERS AND RETURN TO STANGER TAXI RANK ON THE SAME ROUTE

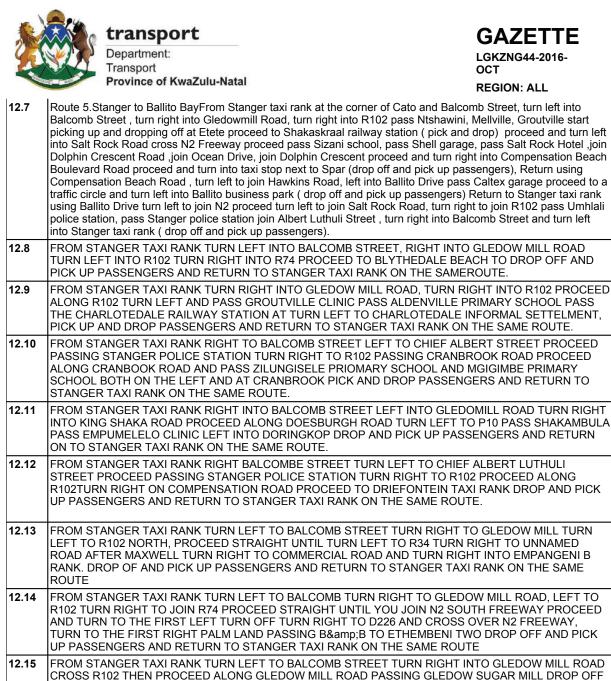
FROM STANGER TAXI RANK TURN RIGHT TO BALCOMB STREET AND LEFT TO ALBERT LUTHULI STREET JOIN R102 PROCEED AND TURN RIGHT TO NOKUKHANYA LUTHULI STREET PASS LUTHULI MUSEUM TURN LEFT AT THE T JUNCTION PASS THE GRAVE YARD AT MELANDA TO DROP OF AND

PICK UP PASSENGERS AND RETURN TO STANGER TAXI RANK ON THE SAME ROUTE.

	<b>transport</b> Department:         Transport         Province of KwaZulu-Natal	GAZETTE LGKZNG44-2016- OCT REGION: ALL
12.19	FROM STANGER TAXI RANK RIGHT INTO BALCOMB STREET INTO KING SHAKA PROCEED INTO DOESBURG ROAD, LEFT I PICK UP PASSENGERS AND RETURN TO STANGER TAXI RAN	NTO LINDELANI ROAD DROP OFF AND
12.20	FROM STANGER TAXI RANK LEFT ONTO BALCOMB STREET LEFT INTO R102 RIGHT INTO R74 PROCEED TO JOIN N2 NOR PLAZA, PROCEED UNTIL TURN RIGHT TO JOIN TO JOIN R618 RIGHT INTO MTUBATUBA TAXI RANK, DROP OFF AND PICK U THE SAME ROUTE.	TH FREEWAY PASS MTHUNZINI TOLL TURN LEFT TO INYATHI ROAD AND TURN
12.21	FROM STANGER TAXI RANK LEFT BALCOMB STREET, TURN RIGHT TO R102 TURN RIGHT INTO NEW GEELERLAND AND D RETURN TO STANGER TYAXI RANK ON THE SAME ROUTE.	
12.22	FROM STANGER TAXI RANK TURN INTO BALCOMB STREET T PASSING STANGER POLICE STATION TURN INTO R102 TURN TO NKOBONGO TOWNSHIP DROP OFF AND PICK UP PASSEN RANK ON THE SAME ROUTE.	RIGHT INTO CEMETERY ROAD PROCEED
12.23	FROM STANGER TAXI RANK TURN RIGHT TO BALCOMB STRI STREET PROCEED STANGER PASSING POLICE STATION JOI CROSSING AND TURN RIGHT INTO NTSHAWINI AREA THEN L AND PICK PASSENGERS AND RETURN TO STANGER TAXI RA	N R102 TURN RIGHT AT GLEDOW LEFT AT MAGANGA COTTAGE TO DROP
12.24	FROM STANGER TAXI RANK TURN INTO BALCOMB STREET LEFT INTO R102 TURN LEFT TO DARNALL ROAD TURN LEFT NYATHIKAZI DROP OFF AND PICK UP PASSENGER AND RET SAME ROUTE	AND PROCEED NYATHIKAZI PROCEED TO
12.25	FROM STANGER TAXI RANK LEFT TO BALCOMB STREET TUP RIGHT TO KING SHAKA ROAD PROCEED ALONG DOESBURG AND DROP OFF PASSENGERS AND RETURN TO STANGER T	ROAD TURN LEFT TO SANSOSI PICK UP
12.26	FROM STANGER TAXI RANK TURN INTO BALCOMB STREET PASSING STANGER POLICE STATION TURN INTO R102 INTO SCHOOL ROAD PROCEED TO NKOBONGO TOWNSHIP DROP RETURN TO STANGER TAXI RANK ON THE SAME ROUTE	SHAKASKRAAL CBD TURN RIGHT INTO
12.27	FROM STANGER TAXI RANK TURN LEFT TO BALCOMB STRE TURN RIGHT INTO KING SHAKA, TURN LEFT INTO MAHATMA STREET ALONG SHAKAVILLE, DROP OFF PASSENGER AND F INTO SHAKAVILLE STREET LEFT TO SCHOOL STREET LEFT NOBAMBA RIGHT TO MFECANE AND DROP OFF AND PICK UF STANGER TAXI RANK ON THE SAME ROUTE.	GANDI ROAD TURN RIGHT INTO CATO PICK UP TURN LEFT TO BAUHINIA RIGHT TO MDIMA RIGHT TO MAFAVUKE, RIGHT TO
12.28	FROM STANGER TAXI RANK TURN LEFT TO BALCOMB STREP PROCEED AND TURN RIGHT TO JOIN R102 ALONG R102 TUR CROSSOVER N2 FREEWAY INTO SHEFIELD BEACH ROAD PR OFF PASSENGERS PASSING CBD TO BP GARAGE TO SHEFIE PASSENGERS AND RETURN TO STANGER TAXI RANK ON TH	IN LEFT SALT ROCK ROAD AND ROCEED SHEFIELD BEACH ROAD DROP ELD BEACH DROP OFF AND PICK UP
12.29	FROM STANGER TAXI RANK TURN INTO BALCOMB STREET T PASSING STANGER POLICE STATION TURN INTO R102 TURI SCHOOL TURN LEFT PROCEED TO SHOMBELA TOWNSHIP D RETURN TO STANGER TAXI RANK ON THE SAME ROUTE	N RIGHT TO ZIHLABATHINI PASSING LLOYD
12.30	FROM STANGER TAXI RANK TURN LEFT INTO BALCOMB STR ROAD TURN LEFT INTO R102 PROCEED TURN LEFT BDWOOD HLOMENDLINI TOWNSHIP DROP OF AND PICK UP PASSENGI ON THE SAME ROUTE.	D ROAD PASS BP GARAGE PROCEED
12.31	FROM STANGER TAXI RANK TURN INTO BALCOMB STREET PROCEED PASSING STANGER POLICE STATION TURN RIGH TOWNSHIP DROP OFF AND PICK UP PASSENGER AND RETU ROUTE.	T R102 PROCEED TUR4 RIGHT TETE
12.32	FROM STANGER TAXI RANK TURN LEFT TO BALCOMB STRE BEFORE PASSING GROUTVILLE HIGH SCHOOL THEN INTO D DROP OFF AND PICK UP PASSENGERS and RETURN TO STA	226 AT THEMBENI ONE (MJOSTY STOP) TO



No.			transport Department: Transport Province of KwaZulu-Natal		GAZETTE LGKZNG44-2016- OCT REGION: ALL	
1)	Ap	plication N	Number: APP0081396	2)	Gazette Number: LGKZNG44-2016-OCT	
3)	ĪD	<b>NO</b> . 75010	UMISANI MHLONGO 95500088 STANGER TAXI OWNERS ASSOCIATION	4)	Applicant Address: P.O. BOX 4555 KWADUKUZA KWA-ZULU NATAL 4450	
5)			nce Holder: NOT APPLICABLE APPLICABLE	6)	Existing Licence Holder Address: NOT APPLICABLE	
7)	Ту	pe of appli	cation: NEW OPERATING LICENCE	8)	Operating Licence Number: NOTAVAILABLE	
9)	Ve	hicle Type	: MINIBUS	10)	1 X 15 (SEATED) + 0 (STANDING)	
11)	Re	gion: ILEN	IBE			
12.1		Balcomb S and drop p		into R idge to		
12.2	2	Route 2.Stanger to MandeniFrom Stanger taxi rank at the corner of Cato and Balcomb Street, turn left into Balcomb Street, turn right into Gledowmill Road, turn left to join R102 proceed passing Newgeudeland, Darnal, Zinkwazi, Fort Pearson Tugela, turn left to join D 258 proceed and turn right into P459 proceed and turn left at the set of robots, proceed and turn left into Mandeni taxi rank, drop off passengers and pick up passengers to Stanger taxi rank using the same route.				
12.3	3	Route 3.Stanger to PietermaritzburgFrom Stanger taxi rank right at the corner of Cato and Balcomb Street, turn right into Balcomb Street, turn left into Cato Street, turn right into Mahtma Ghandi Street which becomes Albert Luthuli Street, join R74, pass Maphumulo, pass Kranskop and proceed with R74 proceed and turn left into R33 proceed passing Seven Oak, pass New Hanover proceed with R33 and turn left to Bhambatha Road which becomes Dr Chota Motala Road becoming Church Street turn left to Pietermaritzburg taxi rank (drop off and pick up passengers to Stanger taxi rank using the same route.)				
12.4	ŀ	Route 4.Stanger to ManguziFrom Stanger taxi rank at the corner of Cato Street and Balcomb Street, turn left into Balcomb Street, turn right into Gledowmill Road, turn left into R102 passing Mandini ,Gingindlovu and turn left into R66, turn right into R102 to Mthunzini, pass Mtunzini , pass Empangeni using R102 join N2 to Mtubatuba pass Hluhluwe, pass Mkhuze, turn right into P522/1 pass Jozini proceed and turn right into P55/2 proceed to Ophondweni and drop off passengers proceed and join R22, proceed until Manguzi then turn right into Manguzi taxi rank (Drop off and pick up passengers and back to Stanger taxi rank )				
12.8		Route 5.Stanger to Ballito BayFrom Stanger taxi rank at the corner of Cato and Balcomb Street, turn left into Balcomb Street, turn right into Gledowmill Road, turn right into R102 pass Ntshawini, Mellville, Groutville start picking up and dropping off at Etete proceed to Shakaskraal railway station ( pick and drop) proceed and turn left into Salt Rock Road cross N2 Freeway proceed pass Sizani school, pass Shell garage, pass Salt Rock Hotel ,join Dolphin Crescent Road ,join Ocean Drive, join Dolphin Crescent proceed and turn right into Spar (drop off and pick up passengers), Return using Compensation Beach Road , turn left to join Hawkins Road, left into Ballito Drive pass Caltex garage proceed to a traffic circle and turn left to join N2 proceed turn left to join Salt Rock Road, turn right to join R102 pass Umhlali police station, pass Stanger police station join Albert Luthuli Street , turn right into Balcomb Street and turn left into Stanger taxi rank ( drop off and pick up passengers).				
12.6	5	FROM STANGER TAXI RANK TURN LEFT INTO BELCOMB STREET TURN LEFT TO GLEDOW MILL TURN RIGHT INTO KING SHAKA STREET TURN LEFT INTO R74 PASS STANGER KEARSENEY, DROP OFF PASSENGERS PASS KWANYONGO SPAZA SHOP AT MADUNDUBE AND DROP OF PASSENGERS TURN LEFT TO GLENDALE ROAD PASSING NYASENI STORE TO EMKHAMBINI STOP AT MADUNDUBE, DROP OFF AND PICK UP AT RETURN TO STANGER TAXI RANK ON THE SAME ROUTE.				




CROSS R102 THEN PROCEED ALONG GLEDOW MILL ROAD PASSING GLEDOW SUGAR MILL DROP OFF PASSENGERS TO GLEDOW MINI MARKET AND DROP OFF AND PICK UP PASSENGERS PROCEED TO GLEDOW MILL MINI MARKET AND DROP OFF AND PICK UP PASSENGERS AND RETURN TO STANGER TAXI RANK IN THE SAME ROUTE. 12.16 FROM STANGER TAXI RANK TURN LEFT INTO BELCOMB STREET TURN LEFT INTO GLEDOW MILL

12.16 FROM STANGER TAXI RANK TURN LEFT INTO BELCOMB STREET TURN LEFT INTO GLEDOW MILL ROUTE, RIGHT INTO KING SHAKA STREET LEFT INTO R74, PROCEED AND TURN LEFT INTO DURBAN STREET INTO GREYTOWN TAXI RANK DROP OFF AND PICK UP PASSENGERS RETURN TO STANGER TAXI RANK ON THE SAME ROUTE.

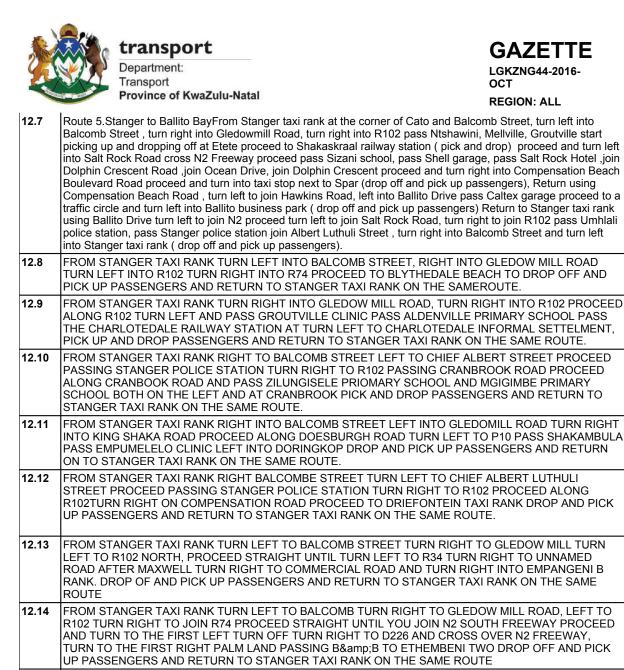
12.17 FROM STANGER TAXI RANK TURN INTO BALCOMB STREET TURN LEFT INTO CHIEF ALBERT STREET PASSING STANGER POLICE STATIONTURN RIGHT TO JOIN R102 PASSING NONHLEVU HIGH SCHOOL AT GROUTVILLE DROP OFF AND PICK UP PASSENGER AND TURN RIGHT TO D393 AT GROUTVILLE DROP OFF AND PICK UP PASSENGERS AND RETURN TO STANGER TAXI RANK ON THE SAME ROUTE
 12.18 FROM STANGER TAXI RANK TURN RIGHT TO BALCOMB STREET AND LEFT TO ALBERT LUTHULI STREET JOIN R102 PROCEED AND TURN RIGHT TO NOKUKHANYA LUTHULI STREET PASS LUTHULI MUSEUM TURN LEFT AT THE T JUNCTION PASS THE GRAVE YARD AT MELANDA TO DROP OF AND

PICK UP PASSENGERS AND RETURN TO STANGER TAXI RANK ON THE SAME ROUTE.

	<b>transport</b> Department:         Transport         Province of KwaZulu-Natal	GAZETTE LGKZNG44-2016- OCT REGION: ALL
12.19	FROM STANGER TAXI RANK RIGHT INTO BALCOMB STREET INTO KING SHAKA PROCEED INTO DOESBURG ROAD, LEFT I PICK UP PASSENGERS AND RETURN TO STANGER TAXI RAN	NTO LINDELANI ROAD DROP OFF AND
12.20	FROM STANGER TAXI RANK LEFT ONTO BALCOMB STREET LEFT INTO R102 RIGHT INTO R74 PROCEED TO JOIN N2 NOR PLAZA, PROCEED UNTIL TURN RIGHT TO JOIN TO JOIN R618 RIGHT INTO MTUBATUBA TAXI RANK, DROP OFF AND PICK U THE SAME ROUTE.	TH FREEWAY PASS MTHUNZINI TOLL TURN LEFT TO INYATHI ROAD AND TURN
12.21	FROM STANGER TAXI RANK LEFT BALCOMB STREET, TURN RIGHT TO R102 TURN RIGHT INTO NEW GEELERLAND AND D RETURN TO STANGER TYAXI RANK ON THE SAME ROUTE.	
12.22	FROM STANGER TAXI RANK TURN INTO BALCOMB STREET T PASSING STANGER POLICE STATION TURN INTO R102 TURN TO NKOBONGO TOWNSHIP DROP OFF AND PICK UP PASSEN RANK ON THE SAME ROUTE.	RIGHT INTO CEMETERY ROAD PROCEED
12.23	FROM STANGER TAXI RANK TURN RIGHT TO BALCOMB STRI STREET PROCEED STANGER PASSING POLICE STATION JOI CROSSING AND TURN RIGHT INTO NTSHAWINI AREA THEN L AND PICK PASSENGERS AND RETURN TO STANGER TAXI RA	N R102 TURN RIGHT AT GLEDOW LEFT AT MAGANGA COTTAGE TO DROP
12.24	FROM STANGER TAXI RANK TURN INTO BALCOMB STREET LEFT INTO R102 TURN LEFT TO DARNALL ROAD TURN LEFT NYATHIKAZI DROP OFF AND PICK UP PASSENGER AND RET SAME ROUTE	AND PROCEED NYATHIKAZI PROCEED TO
12.25	FROM STANGER TAXI RANK LEFT TO BALCOMB STREET TUP RIGHT TO KING SHAKA ROAD PROCEED ALONG DOESBURG AND DROP OFF PASSENGERS AND RETURN TO STANGER T	ROAD TURN LEFT TO SANSOSI PICK UP
12.26	FROM STANGER TAXI RANK TURN INTO BALCOMB STREET PASSING STANGER POLICE STATION TURN INTO R102 INTO SCHOOL ROAD PROCEED TO NKOBONGO TOWNSHIP DROP RETURN TO STANGER TAXI RANK ON THE SAME ROUTE	SHAKASKRAAL CBD TURN RIGHT INTO
12.27	FROM STANGER TAXI RANK TURN LEFT TO BALCOMB STRE TURN RIGHT INTO KING SHAKA, TURN LEFT INTO MAHATMA STREET ALONG SHAKAVILLE, DROP OFF PASSENGER AND F INTO SHAKAVILLE STREET LEFT TO SCHOOL STREET LEFT NOBAMBA RIGHT TO MFECANE AND DROP OFF AND PICK UF STANGER TAXI RANK ON THE SAME ROUTE.	GANDI ROAD TURN RIGHT INTO CATO PICK UP TURN LEFT TO BAUHINIA RIGHT TO MDIMA RIGHT TO MAFAVUKE, RIGHT TO
12.28	FROM STANGER TAXI RANK TURN LEFT TO BALCOMB STREE PROCEED AND TURN RIGHT TO JOIN R102 ALONG R102 TUR CROSSOVER N2 FREEWAY INTO SHEFIELD BEACH ROAD PR OFF PASSENGERS PASSING CBD TO BP GARAGE TO SHEFIE PASSENGERS AND RETURN TO STANGER TAXI RANK ON TH	IN LEFT SALT ROCK ROAD AND ROCEED SHEFIELD BEACH ROAD DROP ELD BEACH DROP OFF AND PICK UP
12.29	FROM STANGER TAXI RANK TURN INTO BALCOMB STREET T PASSING STANGER POLICE STATION TURN INTO R102 TURI SCHOOL TURN LEFT PROCEED TO SHOMBELA TOWNSHIP D RETURN TO STANGER TAXI RANK ON THE SAME ROUTE	N RIGHT TO ZIHLABATHINI PASSING LLOYD
12.30	FROM STANGER TAXI RANK TURN LEFT INTO BALCOMB STR ROAD TURN LEFT INTO R102 PROCEED TURN LEFT BDWOOD HLOMENDLINI TOWNSHIP DROP OF AND PICK UP PASSENGI ON THE SAME ROUTE.	D ROAD PASS BP GARAGE PROCEED
12.31	FROM STANGER TAXI RANK TURN INTO BALCOMB STREET PROCEED PASSING STANGER POLICE STATION TURN RIGH TOWNSHIP DROP OFF AND PICK UP PASSENGER AND RETU ROUTE.	T R102 PROCEED TUR4 RIGHT TETE
12.32	FROM STANGER TAXI RANK TURN LEFT TO BALCOMB STRE BEFORE PASSING GROUTVILLE HIGH SCHOOL THEN INTO D DROP OFF AND PICK UP PASSENGERS and RETURN TO STA	226 AT THEMBENI ONE (MJOSTY STOP) TO




			transport Department: Transport Province of KwaZulu-Natal		GAZETTE LGKZNG44-2016- OCT REGION: ALL	
1)	Ар	plication N	Number: APP0081398	2)	Gazette Number: LGKZNG44-2016-OCT	
3)	ĪD	<b>NO</b> . 75010	UMISANI MHLONGO 95500088 STANGER TAXI OWNERS ASSOCIATION	4)	Applicant Address: P.O. BOX 4555 KWADUKUZA KWA-ZULU NATAL 4450	
5)			nce Holder: NOT APPLICABLE APPLICABLE	6)	Existing Licence Holder Address: NOT APPLICABLE	
7)	Ту	pe of appli	cation: NEW OPERATING LICENCE	8)	Operating Licence Number: NOTAVAILABLE	
9)	Ve	hicle Type	: MINIBUS	10)	1 X 15 (SEATED) + 0 (STANDING)	
11)	Re	gion: ILEN	1BE			
12.1		Balcomb S and drop p		into R dge to		
12.2	2	Route 2.Stanger to MandeniFrom Stanger taxi rank at the corner of Cato and Balcomb Street, turn left into Balcomb Street, turn right into Gledowmill Road, turn left to join R102 proceed passing Newgeudeland, Darnal, Zinkwazi, Fort Pearson Tugela, turn left to join D 258 proceed and turn right into P459 proceed and turn left at the set of robots, proceed and turn left into Mandeni taxi rank, drop off passengers and pick up passengers to Stanger taxi rank using the same route.				
12.3	•	Route 3.Stanger to PietermaritzburgFrom Stanger taxi rank right at the corner of Cato and Balcomb Street, turn right into Balcomb Street, turn left into Cato Street, turn right into Mahtma Ghandi Street which becomes Albert Luthuli Street, join R74, pass Maphumulo, pass Kranskop and proceed with R74 proceed and turn left into R33 proceed passing Seven Oak, pass New Hanover proceed with R33 and turn left to Bhambatha Road which becomes Dr Chota Motala Road becoming Church Street turn left to Pietermaritzburg taxi rank (drop off and pick up passengers to Stanger taxi rank using the same route.)				
12.4		Route 4.Stanger to ManguziFrom Stanger taxi rank at the corner of Cato Street and Balcomb Street, turn left into Balcomb Street, turn right into Gledowmill Road, turn left into R102 passing Mandini ,Gingindlovu and turn left into R66, turn right into R102 to Mthunzini, pass Mtunzini , pass Empangeni using R102 join N2 to Mtubatuba pass Hluhluwe, pass Mkhuze, turn right into P522/1 pass Jozini proceed and turn right into P55/2 proceed to Ophondweni and drop off passengers proceed and join R22, proceed until Manguzi then turn right into Manguzi taxi rank( Drop off and pick up passengers and back to Stanger taxi rank )				
12.5		Route 5.Stanger to Ballito BayFrom Stanger taxi rank at the corner of Cato and Balcomb Street, turn left into Balcomb Street, turn right into Gledowmill Road, turn right into R102 pass Ntshawini, Mellville, Groutville start picking up and dropping off at Etete proceed to Shakaskraal railway station (pick and drop) proceed and turn left into Salt Rock Road cross N2 Freeway proceed pass Sizani school, pass Shell garage, pass Salt Rock Hotel ,join Dolphin Crescent Road ,join Ocean Drive, join Dolphin Crescent proceed and turn right into Compensation Beach Boulevard Road proceed and turn left to join Hawkins Road, left into Ballito Drive pass Caltex garage proceed to a traffic circle and turn left to join N2 proceed turn left to join Salt Rock Road, turn right to join R102 pass Umhlali police station, pass Stanger police station join Albert Luthuli Street , turn right into Balcomb Street and turn left into Stanger taxi rank ( drop off and pick up passengers).				
12.6	FROM STANGER TAXI RANK TURN LEFT INTO BELCOMB STREET TURN LEFT TO GLEDOW MILL TURN RIGHT INTO KING SHAKA STREET TURN LEFT INTO R74 PASS STANGER KEARSENEY, DROP OFF PASSENGERS PASS KWANYONGO SPAZA SHOP AT MADUNDUBE AND DROP OF PASSENGERS TURN LEFT TO GLENDALE ROAD PASSING NYASENI STORE TO EMKHAMBINI STOP AT MADUNDUBE, DROP OFF AND PICK UP AT RETURN TO STANGER TAXI RANK ON THE SAME ROUTE.					



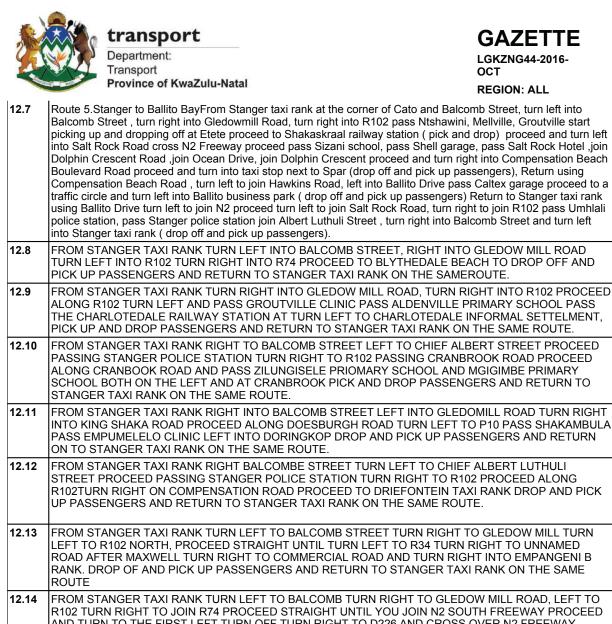
- 12.15 FROM STANGER TAXI RANK TURN LEFT TO BALCOMB STREET TURN RIGHT INTO GLEDOW MILL ROAD CROSS R102 THEN PROCEED ALONG GLEDOW MILL ROAD PASSING GLEDOW SUGAR MILL DROP OFF PASSENGERS TO GLEDOW MINI MARKET AND DROP OFF AND PICK UP PASSENGERS PROCEED TO GLEDOW MILL MINI MARKET AND DROP OFF AND PICK UP PASSENGERS AND RETURN TO STANGER TAXI RANK IN THE SAME ROUTE.
- 12.16 FROM STANGER TAXI RANK TURN LEFT INTO BELCOMB STREET TURN LEFT INTO GLEDOW MILL ROUTE, RIGHT INTO KING SHAKA STREET LEFT INTO R74, PROCEED AND TURN LEFT INTO DURBAN STREET INTO GREYTOWN TAXI RANK DROP OFF AND PICK UP PASSENGERS RETURN TO STANGER TAXI RANK ON THE SAME ROUTE.
- 12.17 FROM STANGER TAXI RANK TURN INTO BALCOMB STREET TURN LEFT INTO CHIEF ALBERT STREET PASSING STANGER POLICE STATIONTURN RIGHT TO JOIN R102 PASSING NONHLEVU HIGH SCHOOL AT GROUTVILLE DROP OFF AND PICK UP PASSENGER AND TURN RIGHT TO D393 AT GROUTVILLE DROP OFF AND PICK UP PASSENGERS AND RETURN TO STANGER TAXI RANK ON THE SAME ROUTE
   12.18 FROM STANGER TAXI RANK TURN RIGHT TO BALCOMB STREET AND LEFT TO ALBERT LUTHULI STREET JOIN R102 PROCEED AND TURN RIGHT TO NOKUKHANYA LUTHULI STREET PASS LUTHULI MUSEUM TURN LEFT AT THE T JUNCTION PASS THE GRAVE YARD AT MELANDA TO DROP OF AND PICK UP PASSENGERS AND RETURN TO STANGER TAXI RANK ON THE SAME ROUTE.

This gazette is also available free online at www.gpwonline.co.za

	<b>transport</b> Department:         Transport         Province of KwaZulu-Natal	GAZETTE LGKZNG44-2016- OCT REGION: ALL
12.19	FROM STANGER TAXI RANK RIGHT INTO BALCOMB STREET INTO KING SHAKA PROCEED INTO DOESBURG ROAD, LEFT PICK UP PASSENGERS AND RETURN TO STANGER TAXI RAI	INTO LINDELANI ROAD DROP OFF AND
12.20	FROM STANGER TAXI RANK LEFT ONTO BALCOMB STREET LEFT INTO R102 RIGHT INTO R74 PROCEED TO JOIN N2 NOF PLAZA, PROCEED UNTIL TURN RIGHT TO JOIN TO JOIN R618 RIGHT INTO MTUBATUBA TAXI RANK, DROP OFF AND PICK U THE SAME ROUTE.	RTH FREEWAY PASS MTHUNZINI TOLL
12.21	FROM STANGER TAXI RANK LEFT BALCOMB STREET, TURN RIGHT TO R102 TURN RIGHT INTO NEW GEELERLAND AND I RETURN TO STANGER TYAXI RANK ON THE SAME ROUTE.	
12.22	FROM STANGER TAXI RANK TURN INTO BALCOMB STREET PASSING STANGER POLICE STATION TURN INTO R102 TURN TO NKOBONGO TOWNSHIP DROP OFF AND PICK UP PASSEI RANK ON THE SAME ROUTE.	N RIGHT INTO CEMETERY ROAD PROCEED
12.23	FROM STANGER TAXI RANK TURN RIGHT TO BALCOMB STR STREET PROCEED STANGER PASSING POLICE STATION JO CROSSING AND TURN RIGHT INTO NTSHAWINI AREA THEN I AND PICK PASSENGERS AND RETURN TO STANGER TAXI R	IN R102 TURN RIGHT AT GLEDOW LEFT AT MAGANGA COTTAGE TO DROP
12.24	FROM STANGER TAXI RANK TURN INTO BALCOMB STREET LEFT INTO R102 TURN LEFT TO DARNALL ROAD TURN LEFT NYATHIKAZI DROP OFF AND PICK UP PASSENGER AND RET SAME ROUTE	AND PROCEED NYATHIKAZI PROCEED TO
12.25	FROM STANGER TAXI RANK LEFT TO BALCOMB STREET TU RIGHT TO KING SHAKA ROAD PROCEED ALONG DOESBURG AND DROP OFF PASSENGERS AND RETURN TO STANGER T	ROAD TURN LEFT TO SANSOSI PICK UP
12.26	FROM STANGER TAXI RANK TURN INTO BALCOMB STREET PASSING STANGER POLICE STATION TURN INTO R102 INTO SCHOOL ROAD PROCEED TO NKOBONGO TOWNSHIP DROP RETURN TO STANGER TAXI RANK ON THE SAME ROUTE	SHAKASKRAAL CBD TURN RIGHT INTO
12.27	FROM STANGER TAXI RANK TURN LEFT TO BALCOMB STRE TURN RIGHT INTO KING SHAKA, TURN LEFT INTO MAHATMA STREET ALONG SHAKAVILLE, DROP OFF PASSENGER AND I INTO SHAKAVILLE STREET LEFT TO SCHOOL STREET LEFT NOBAMBA RIGHT TO MFECANE AND DROP OFF AND PICK U STANGER TAXI RANK ON THE SAME ROUTE.	GANDI ROAD TURN RIGHT INTO CATO PICK UP TURN LEFT TO BAUHINIA RIGHT TO MDIMA RIGHT TO MAFAVUKE, RIGHT TO
12.28	FROM STANGER TAXI RANK TURN LEFT TO BALCOMB STRE PROCEED AND TURN RIGHT TO JOIN R102 ALONG R102 TUR CROSSOVER N2 FREEWAY INTO SHEFIELD BEACH ROAD PF OFF PASSENGERS PASSING CBD TO BP GARAGE TO SHEFII PASSENGERS AND RETURN TO STANGER TAXI RANK ON TH	RN LEFT SALT ROCK ROAD AND ROCEED SHEFIELD BEACH ROAD DROP ELD BEACH DROP OFF AND PICK UP
12.29	FROM STANGER TAXI RANK TURN INTO BALCOMB STREET PASSING STANGER POLICE STATION TURN INTO R102 TUR SCHOOL TURN LEFT PROCEED TO SHOMBELA TOWNSHIP D RETURN TO STANGER TAXI RANK ON THE SAME ROUTE	N RIGHT TO ZIHLABATHINI PASSING LLOYD
12.30	FROM STANGER TAXI RANK TURN LEFT INTO BALCOMB STF ROAD TURN LEFT INTO R102 PROCEED TURN LEFT BDWOO HLOMENDLINI TOWNSHIP DROP OF AND PICK UP PASSENG ON THE SAME ROUTE.	D ROAD PASS BP GARAGE PROCEED
12.31	FROM STANGER TAXI RANK TURN INTO BALCOMB STREET PROCEED PASSING STANGER POLICE STATION TURN RIGH TOWNSHIP DROP OFF AND PICK UP PASSENGER AND RETU ROUTE.	T R102 PROCEED TUR4 RIGHT TETE
12.32	FROM STANGER TAXI RANK TURN LEFT TO BALCOMB STRE BEFORE PASSING GROUTVILLE HIGH SCHOOL THEN INTO D DROP OFF AND PICK UP PASSENGERS and RETURN TO STA	226 AT THEMBENI ONE (MJOSTY STOP) TO



			transport Department: Transport Province of KwaZulu-Natal		GAZETTE LGKZNG44-2016- OCT REGION: ALL	
1)	Ар	plication N	lumber: APP0081455	2)	Gazette Number: LGKZNG44-2016-OCT	
3)	ĪD	NO. 58123	M NGCAMU 05268081 STANGER TAXI OWNERS ASSOCIATION	4)	Applicant Address: P O BOX 4555 KWADUKUZA KWA-ZULU NATAL 4450	
5)			nce Holder: NOT APPLICABLE APPLICABLE	6)	Existing Licence Holder Address: NOT APPLICABLE	
7)	Ту	pe of appli	cation: NEW OPERATING LICENCE	8)	Operating Licence Number: NOTAVAILABLE	
9)	Ve	hicle Type	: MINIBUS	10)	1 X 15 (SEATED) + 0 (STANDING)	
11)	Re	gion: ILEN	IBE			
12.1		Balcomb S and drop p		into R idge to		
12.2	2	<ul> <li>Route 2.Stanger to MandeniFrom Stanger taxi rank at the corner of Cato and Balcomb Street, turn left into Balcomb Street, turn right into Gledowmill Road, turn left to join R102 proceed passing Newgeudeland, Darnal, Zinkwazi, Fort Pearson Tugela, turn left to join D 258 proceed and turn right into P459 proceed and turn left at the set of robots, proceed and turn left into Mandeni taxi rank, drop off passengers and pick up passengers to Stange taxi rank using the same route.</li> </ul>				
12.3	•	right into E Luthuli Str proceed pa becomes I	alcomb Street, turn left into Cato Street, turn eet, join R74 , pass Maphumulo, pass Kransko assing Seven Oak, pass New Hanover procee	right ir op and d with et turn	ht at the corner of Cato and Balcomb Street, turn nto Mahtma Ghandi Street which becomes Albert I proceed with R74 proceed and turn left into R33 R33 and turn left to Bhambatha Road which left to Pietermaritzburg taxi rank (drop off and pick	
12.4		Balcomb S into R66, t pass Hluhl Ophondwe	Street , turn right into Gledowmill Road, turn lef urn right into R102 to Mthunzini, pass Mtunzin uwe, pass Mkhuze, turn right into P522/1 pass	t into F i , pas s Jozin R22, pi	er of Cato Street and Balcomb Street, turn left into R102 passing Mandini ,Gingindlovu and turn left s Empangeni using R102 join N2 to Mtubatuba ni proceed and turn right into P55/2 proceed to roceed until Manguzi then turn right into Manguzi er taxi rank )	
12.5		Balcomb S picking up into Salt R Dolphin Ci Boulevard Compensa traffic circl using Balli police stat into Stang	Street , turn right into Gledowmill Road, turn rig and dropping off at Etete proceed to Shakask ock Road cross N2 Freeway proceed pass Siz rescent Road ,join Ocean Drive, join Dolphin C Road proceed and turn into taxi stop next to S ation Beach Road , turn left to join Hawkins Ro e and turn left into Ballito business park ( drop to Drive turn left to join N2 proceed turn left to ion, pass Stanger police station join Albert Lut er taxi rank ( drop off and pick up passengers)	ht into raal ra zani sc Crescer Spar (d ad, lef off an join Sa huli Str	prner of Cato and Balcomb Street, turn left into b R102 pass Ntshawini, Mellville, Groutville start hilway station ( pick and drop) proceed and turn left chool, pass Shell garage, pass Salt Rock Hotel ,join nt proceed and turn right into Compensation Beach frop off and pick up passengers), Return using ft into Ballito Drive pass Caltex garage proceed to a id pick up passengers) Return to Stanger taxi rank alt Rock Road, turn right to join R102 pass Umhlali reet , turn right into Balcomb Street and turn left	
12.6	;	RIGHT IN PASSENG LEFT TO (	TO KING SHAKA STREET TURN LEFT INTO SERS PASS KWANYONGO SPAZA SHOP AT	R74 F MAD RE TO	UNDUBE AND DROP OF PASSENGERS TURN EMKHAMBINI STOP AT MADUNDUBE, DROP	




 AND TURN TO THE FIRST LEFT TURN OFF TURN RIGHT TO D226 AND CROSS OVER N2 FREEWAY, TURN TO THE FIRST RIGHT PALM LAND PASSING B&B TO ETHEMBENI TWO DROP OFF AND PICK UP PASSENGERS AND RETURN TO STANGER TAXI RANK ON THE SAME ROUTE
 12.15 FROM STANGER TAXI RANK TURN LEFT TO BALCOMB STREET TURN RIGHT INTO GLEDOW MILL ROAD CROSS R102 THEN PROCEED ALONG GLEDOW MILL ROAD PASSING GLEDOW SUGAR MILL DROP OFF PASSENGERS TO GLEDOW MINI MARKET AND DROP OFF AND PICK UP PASSENGERS PROCEED TO GLEDOW MILL MINI MARKET AND DROP OFF AND PICK UP PASSENGERS AND RETURN TO STANGER TAXI RANK IN THE SAME ROUTE.

12.16 FROM STANGER TAXI RANK TURN LEFT INTO BELCOMB STREET TURN LEFT INTO GLEDOW MILL ROUTE, RIGHT INTO KING SHAKA STREET LEFT INTO R74, PROCEED AND TURN LEFT INTO DURBAN STREET INTO GREYTOWN TAXI RANK DROP OFF AND PICK UP PASSENGERS RETURN TO STANGER TAXI RANK ON THE SAME ROUTE.

 12.17 FROM STANGER TAXI RANK TURN INTO BALCOMB STREET TURN LEFT INTO CHIEF ALBERT STREET PASSING STANGER POLICE STATIONTURN RIGHT TO JOIN R102 PASSING NONHLEVU HIGH SCHOOL AT GROUTVILLE DROP OFF AND PICK UP PASSENGER AND TURN RIGHT TO D393 AT GROUTVILLE DROP OFF AND PICK UP PASSENGERS AND RETURN TO STANGER TAXI RANK ON THE SAME ROUTE
 12.18 FROM STANGER TAXI RANK TURN RIGHT TO BALCOMB STREET AND LEFT TO ALBERT LUTHULI STREET JOIN R102 PROCEED AND TURN RIGHT TO NOKUKHANYA LUTHULI STREET PASS LUTHULI MUSEUM TURN LEFT AT THE T JUNCTION PASS THE GRAVE YARD AT MELANDA TO DROP OF AND

	<b>transport</b> Department:         Transport         Province of KwaZulu-Natal	GAZETTE LGKZNG44-2016- OCT REGION: ALL
12.19	FROM STANGER TAXI RANK RIGHT INTO BALCOMB STREET INTO KING SHAKA PROCEED INTO DOESBURG ROAD, LEFT I PICK UP PASSENGERS AND RETURN TO STANGER TAXI RAN	NTO LINDELANI ROAD DROP OFF AND
12.20	FROM STANGER TAXI RANK LEFT ONTO BALCOMB STREET LEFT INTO R102 RIGHT INTO R74 PROCEED TO JOIN N2 NOR PLAZA, PROCEED UNTIL TURN RIGHT TO JOIN TO JOIN R618 RIGHT INTO MTUBATUBA TAXI RANK, DROP OFF AND PICK U THE SAME ROUTE.	TH FREEWAY PASS MTHUNZINI TOLL TURN LEFT TO INYATHI ROAD AND TURN
12.21	FROM STANGER TAXI RANK LEFT BALCOMB STREET, TURN RIGHT TO R102 TURN RIGHT INTO NEW GEELERLAND AND D RETURN TO STANGER TYAXI RANK ON THE SAME ROUTE.	
12.22	FROM STANGER TAXI RANK TURN INTO BALCOMB STREET T PASSING STANGER POLICE STATION TURN INTO R102 TURN TO NKOBONGO TOWNSHIP DROP OFF AND PICK UP PASSEN RANK ON THE SAME ROUTE.	RIGHT INTO CEMETERY ROAD PROCEED
12.23	FROM STANGER TAXI RANK TURN RIGHT TO BALCOMB STRI STREET PROCEED STANGER PASSING POLICE STATION JOI CROSSING AND TURN RIGHT INTO NTSHAWINI AREA THEN L AND PICK PASSENGERS AND RETURN TO STANGER TAXI RA	N R102 TURN RIGHT AT GLEDOW LEFT AT MAGANGA COTTAGE TO DROP
12.24	FROM STANGER TAXI RANK TURN INTO BALCOMB STREET LEFT INTO R102 TURN LEFT TO DARNALL ROAD TURN LEFT NYATHIKAZI DROP OFF AND PICK UP PASSENGER AND RET SAME ROUTE	AND PROCEED NYATHIKAZI PROCEED TO
12.25	FROM STANGER TAXI RANK LEFT TO BALCOMB STREET TUP RIGHT TO KING SHAKA ROAD PROCEED ALONG DOESBURG AND DROP OFF PASSENGERS AND RETURN TO STANGER T	ROAD TURN LEFT TO SANSOSI PICK UP
12.26	FROM STANGER TAXI RANK TURN INTO BALCOMB STREET PASSING STANGER POLICE STATION TURN INTO R102 INTO SCHOOL ROAD PROCEED TO NKOBONGO TOWNSHIP DROP RETURN TO STANGER TAXI RANK ON THE SAME ROUTE	SHAKASKRAAL CBD TURN RIGHT INTO
12.27	FROM STANGER TAXI RANK TURN LEFT TO BALCOMB STRE TURN RIGHT INTO KING SHAKA, TURN LEFT INTO MAHATMA STREET ALONG SHAKAVILLE, DROP OFF PASSENGER AND F INTO SHAKAVILLE STREET LEFT TO SCHOOL STREET LEFT NOBAMBA RIGHT TO MFECANE AND DROP OFF AND PICK UF STANGER TAXI RANK ON THE SAME ROUTE.	GANDI ROAD TURN RIGHT INTO CATO PICK UP TURN LEFT TO BAUHINIA RIGHT TO MDIMA RIGHT TO MAFAVUKE, RIGHT TO
12.28	FROM STANGER TAXI RANK TURN LEFT TO BALCOMB STREE PROCEED AND TURN RIGHT TO JOIN R102 ALONG R102 TUR CROSSOVER N2 FREEWAY INTO SHEFIELD BEACH ROAD PR OFF PASSENGERS PASSING CBD TO BP GARAGE TO SHEFIE PASSENGERS AND RETURN TO STANGER TAXI RANK ON TH	IN LEFT SALT ROCK ROAD AND ROCEED SHEFIELD BEACH ROAD DROP ELD BEACH DROP OFF AND PICK UP
12.29	FROM STANGER TAXI RANK TURN INTO BALCOMB STREET T PASSING STANGER POLICE STATION TURN INTO R102 TURI SCHOOL TURN LEFT PROCEED TO SHOMBELA TOWNSHIP D RETURN TO STANGER TAXI RANK ON THE SAME ROUTE	N RIGHT TO ZIHLABATHINI PASSING LLOYD
12.30	FROM STANGER TAXI RANK TURN LEFT INTO BALCOMB STR ROAD TURN LEFT INTO R102 PROCEED TURN LEFT BDWOOD HLOMENDLINI TOWNSHIP DROP OF AND PICK UP PASSENGI ON THE SAME ROUTE.	D ROAD PASS BP GARAGE PROCEED
12.31	FROM STANGER TAXI RANK TURN INTO BALCOMB STREET PROCEED PASSING STANGER POLICE STATION TURN RIGH TOWNSHIP DROP OFF AND PICK UP PASSENGER AND RETU ROUTE.	T R102 PROCEED TUR4 RIGHT TETE
12.32	FROM STANGER TAXI RANK TURN LEFT TO BALCOMB STRE BEFORE PASSING GROUTVILLE HIGH SCHOOL THEN INTO D DROP OFF AND PICK UP PASSENGERS and RETURN TO STA	226 AT THEMBENI ONE (MJOSTY STOP) TO



			transport Department: Transport Province of KwaZulu-Natal			<b>2ETTE</b> G44-2016- N: ALL
1)	Ар	plication N	lumber: APP0081458	2)	Gazette Number: LGKZNG44	-2016-OCT
3)	ID I	<b>NO</b> . 58123	M NGCAMU 05268081 STANGER TAXI OWNERS ASSOCIATION	4)	Applicant Address: P O BOX 4555 KWADUKUZA KWA-ZULU NATAL 4450	
5)			nce Holder: NOT APPLICABLE APPLICABLE	6)	Existing Licence Holder Add NOT APPLICABLE	ress:
7)	Тур	be of appli	cation: NEW OPERATING LICENCE	8)	Operating Licence Number: I	NOTAVAILABLE
9)	Veh	nicle Type	: MINIBUS	10)	1 X 15 (SEATED) + 0 (STAND	ING)
11)	Reç	gion: ILEN	IBE			
12.1		Balcomb S and drop p	tanger to DarnalFrom Stanger taxi rank at the Street, turn right into Gledowmill Road, turn left bassengers) proceed and turn right, cross a bri s at the corner of Nallah and Samardee Road	into R dge to	102 turn left into D 159 cross rai wards Hullet Sugarmill drop off a	ilway bridge (pick
12.2		Balcomb S Zinkwazi, I set of robo	tanger to MandeniFrom Stanger taxi rank at th Street, turn right into Gledowmill Road, turn left Fort Pearson Tugela, turn left to join D 258 pro ts, proceed and turn left into Mandeni taxi rand sing the same route.	to joir	R102 proceed passing Newgeu and turn right into P459 proceed	udeland, Darnal, and turn left at the
12.3		right into E Luthuli Stro proceed pa becomes [	anger to PietermaritzburgFrom Stanger taxi ra Balcomb Street, turn left into Cato Street, turn eet, join R74, pass Maphumulo, pass Kransko assing Seven Oak, pass New Hanover procee Dr Chota Motala Road becoming Church Stree gers to Stanger taxi rank using the same route	right ir op and d with et turn	to Mahtma Ghandi Street which proceed with R74 proceed and R33 and turn left to Bhambatha	becomes Albert turn left into R33 Road which
12.4	i	Balcomb S into R66, t pass Hluhl Ophondwe	anger to ManguziFrom Stanger taxi rank at th Street , turn right into Gledowmill Road, turn lef urn right into R102 to Mthunzini, pass Mtunzin uwe, pass Mkhuze, turn right into P522/1 pass en and drop off passengers proceed and join F Drop off and pick up passengers and back to S	t into I i , pas s Jozin R22, p	R102 passing Mandini ,Gingindl s Empangeni using R102 join N2 i proceed and turn right into P55 roceed until Manguzi then turn ri	ovu and turn left 2 to Mtubatuba 5/2 proceed to
12.5		Balcomb S picking up into Salt R Dolphin Cr Boulevard Compensa traffic circle using Balli police stati	anger to Ballito BayFrom Stanger taxi rank at Street , turn right into Gledowmill Road, turn rig and dropping off at Etete proceed to Shakask ock Road cross N2 Freeway proceed pass Siz rescent Road ,join Ocean Drive, join Dolphin C Road proceed and turn into taxi stop next to S ation Beach Road , turn left to join Hawkins Ro e and turn left into Ballito business park ( drop to Drive turn left to join N2 proceed turn left to ion, pass Stanger police station join Albert Lut er taxi rank ( drop off and pick up passengers)	ht into raal ra zani sc rescer Spar (d ad, lef off an join Sa huli St	R102 pass Ntshawini, Mellville, ilway station (pick and drop) pri hool, pass Shell garage, pass S nt proceed and turn right into Co rop off and pick up passengers), t into Ballito Drive pass Caltex g d pick up passengers) Return to alt Rock Road, turn right to join F	Groutville start oceed and turn left alt Rock Hotel ,join mpensation Beach , Return using arage proceed to a Stanger taxi rank R102 pass Umhlali
12.6		RIGHT IN PASSENG LEFT TO (	ANGER TAXI RANK TURN LEFT INTO BELC TO KING SHAKA STREET TURN LEFT INTO GERS PASS KWANYONGO SPAZA SHOP AT GLENDALE ROAD PASSING NYASENI STOP PICK UP AT RETURN TO STANGER TAXI R	R74 F MAD RE TO	ASS STANGER KEARSENEY, JNDUBE AND DROP OF PASS EMKHAMBINI STOP AT MADU	DROP OFF ENGERS TURN



12.14 FROM STANGER TAXI RANK TURN LEFT TO BALCOMB TURN RIGHT TO GLEDOW MILL ROAD, LEFT TO R102 TURN RIGHT TO JOIN R74 PROCEED STRAIGHT UNTIL YOU JOIN N2 SOUTH FREEWAY PROCEED AND TURN TO THE FIRST LEFT TURN OFF TURN RIGHT TO D226 AND CROSS OVER N2 FREEWAY, TURN TO THE FIRST RIGHT PALM LAND PASSING B&B TO ETHEMBENI TWO DROP OFF AND PICK UP PASSENGERS AND RETURN TO STANGER TAXI RANK ON THE SAME ROUTE

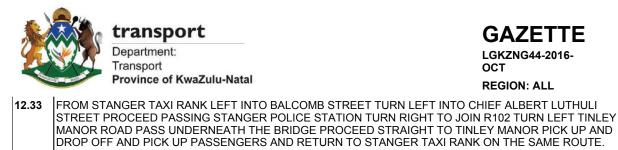
12.15 FROM STANGER TAXI RANK TURN LEFT TO BALCOMB STREET TURN RIGHT INTO GLEDOW MILL ROAD CROSS R102 THEN PROCEED ALONG GLEDOW MILL ROAD PASSING GLEDOW SUGAR MILL DROP OFF PASSENGERS TO GLEDOW MINI MARKET AND DROP OFF AND PICK UP PASSENGERS PROCEED TO GLEDOW MILL MINI MARKET AND DROP OFF AND PICK UP PASSENGERS AND RETURN TO STANGER TAXI RANK IN THE SAME ROUTE.

12.16 FROM STANGER TAXI RANK TURN LEFT INTO BELCOMB STREET TURN LEFT INTO GLEDOW MILL ROUTE, RIGHT INTO KING SHAKA STREET LEFT INTO R74, PROCEED AND TURN LEFT INTO DURBAN STREET INTO GREYTOWN TAXI RANK DROP OFF AND PICK UP PASSENGERS RETURN TO STANGER TAXI RANK ON THE SAME ROUTE.

12.17 FROM STANGER TAXI RANK TURN INTO BALCOMB STREET TURN LEFT INTO CHIEF ALBERT STREET PASSING STANGER POLICE STATIONTURN RIGHT TO JOIN R102 PASSING NONHLEVU HIGH SCHOOL AT GROUTVILLE DROP OFF AND PICK UP PASSENGER AND TURN RIGHT TO D393 AT GROUTVILLE DROP OFF AND PICK UP PASSENGERS AND RETURN TO STANGER TAXI RANK ON THE SAME ROUTE
 12.18 FROM STANGER TAXI RANK TURN RIGHT TO BALCOMB STREET AND LEFT TO ALBERT LUTHULI STREET JOIN R102 PROCEED AND TURN RIGHT TO NOKUKHANYA LUTHULI STREET PASS LUTHULI

MUSEUM TURN LEFT AT THE T JUNCTION PASS THE GRAVE YARD AT MELANDA TO DROP OF AND PICK UP PASSENGERS AND RETURN TO STANGER TAXI RANK ON THE SAME ROUTE.

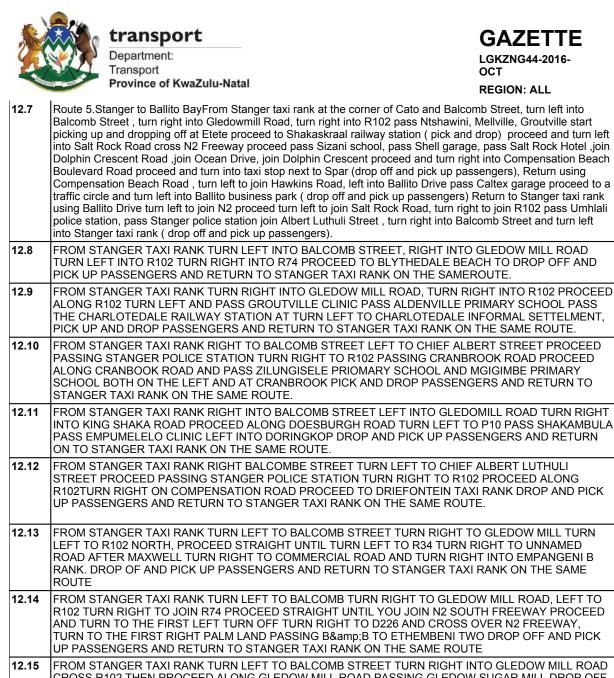
	<b>transport</b> Department:         Transport         Province of KwaZulu-Natal	GAZETTE LGKZNG44-2016- OCT REGION: ALL
12.19	FROM STANGER TAXI RANK RIGHT INTO BALCOMB STREET INTO KING SHAKA PROCEED INTO DOESBURG ROAD, LEFT PICK UP PASSENGERS AND RETURN TO STANGER TAXI RAI	INTO LINDELANI ROAD DROP OFF AND
12.20	FROM STANGER TAXI RANK LEFT ONTO BALCOMB STREET LEFT INTO R102 RIGHT INTO R74 PROCEED TO JOIN N2 NOF PLAZA, PROCEED UNTIL TURN RIGHT TO JOIN TO JOIN R618 RIGHT INTO MTUBATUBA TAXI RANK, DROP OFF AND PICK U THE SAME ROUTE.	RTH FREEWAY PASS MTHUNZINI TOLL
12.21	FROM STANGER TAXI RANK LEFT BALCOMB STREET, TURN RIGHT TO R102 TURN RIGHT INTO NEW GEELERLAND AND I RETURN TO STANGER TYAXI RANK ON THE SAME ROUTE.	
12.22	FROM STANGER TAXI RANK TURN INTO BALCOMB STREET PASSING STANGER POLICE STATION TURN INTO R102 TURN TO NKOBONGO TOWNSHIP DROP OFF AND PICK UP PASSEI RANK ON THE SAME ROUTE.	N RIGHT INTO CEMETERY ROAD PROCEED
12.23	FROM STANGER TAXI RANK TURN RIGHT TO BALCOMB STR STREET PROCEED STANGER PASSING POLICE STATION JO CROSSING AND TURN RIGHT INTO NTSHAWINI AREA THEN I AND PICK PASSENGERS AND RETURN TO STANGER TAXI R	IN R102 TURN RIGHT AT GLEDOW LEFT AT MAGANGA COTTAGE TO DROP
12.24	FROM STANGER TAXI RANK TURN INTO BALCOMB STREET LEFT INTO R102 TURN LEFT TO DARNALL ROAD TURN LEFT NYATHIKAZI DROP OFF AND PICK UP PASSENGER AND RET SAME ROUTE	AND PROCEED NYATHIKAZI PROCEED TO
12.25	FROM STANGER TAXI RANK LEFT TO BALCOMB STREET TU RIGHT TO KING SHAKA ROAD PROCEED ALONG DOESBURG AND DROP OFF PASSENGERS AND RETURN TO STANGER T	ROAD TURN LEFT TO SANSOSI PICK UP
12.26	FROM STANGER TAXI RANK TURN INTO BALCOMB STREET PASSING STANGER POLICE STATION TURN INTO R102 INTO SCHOOL ROAD PROCEED TO NKOBONGO TOWNSHIP DROP RETURN TO STANGER TAXI RANK ON THE SAME ROUTE	SHAKASKRAAL CBD TURN RIGHT INTO
12.27	FROM STANGER TAXI RANK TURN LEFT TO BALCOMB STRE TURN RIGHT INTO KING SHAKA, TURN LEFT INTO MAHATMA STREET ALONG SHAKAVILLE, DROP OFF PASSENGER AND I INTO SHAKAVILLE STREET LEFT TO SCHOOL STREET LEFT NOBAMBA RIGHT TO MFECANE AND DROP OFF AND PICK U STANGER TAXI RANK ON THE SAME ROUTE.	GANDI ROAD TURN RIGHT INTO CATO PICK UP TURN LEFT TO BAUHINIA RIGHT TO MDIMA RIGHT TO MAFAVUKE, RIGHT TO
12.28	FROM STANGER TAXI RANK TURN LEFT TO BALCOMB STRE PROCEED AND TURN RIGHT TO JOIN R102 ALONG R102 TUR CROSSOVER N2 FREEWAY INTO SHEFIELD BEACH ROAD PF OFF PASSENGERS PASSING CBD TO BP GARAGE TO SHEFI PASSENGERS AND RETURN TO STANGER TAXI RANK ON TH	RN LEFT SALT ROCK ROAD AND ROCEED SHEFIELD BEACH ROAD DROP ELD BEACH DROP OFF AND PICK UP
12.29	FROM STANGER TAXI RANK TURN INTO BALCOMB STREET PASSING STANGER POLICE STATION TURN INTO R102 TUR SCHOOL TURN LEFT PROCEED TO SHOMBELA TOWNSHIP D RETURN TO STANGER TAXI RANK ON THE SAME ROUTE	N RIGHT TO ZIHLABATHINI PASSING LLOYD
12.30	FROM STANGER TAXI RANK TURN LEFT INTO BALCOMB STF ROAD TURN LEFT INTO R102 PROCEED TURN LEFT BDWOO HLOMENDLINI TOWNSHIP DROP OF AND PICK UP PASSENG ON THE SAME ROUTE.	D ROAD PASS BP GARAGE PROCEED
12.31	FROM STANGER TAXI RANK TURN INTO BALCOMB STREET PROCEED PASSING STANGER POLICE STATION TURN RIGH TOWNSHIP DROP OFF AND PICK UP PASSENGER AND RETU ROUTE.	T R102 PROCEED TUR4 RIGHT TETE
12.32	FROM STANGER TAXI RANK TURN LEFT TO BALCOMB STRE BEFORE PASSING GROUTVILLE HIGH SCHOOL THEN INTO D DROP OFF AND PICK UP PASSENGERS and RETURN TO STA	226 AT THEMBENI ONE (MJOSTY STOP) TO





**REGION: ALL** 

			transport Department: Transport Province of KwaZulu-Natal			GAZETTE LGKZNG44-2016- OCT REGION: ALL
1)	Ар	plication N	lumber: APP0081466	2)	Gazette Number: LG	KZNG44-2016-OCT
3)	ĪD	NO. 58123	M NGCAMU 05268081 STANGER TAXI OWNERS ASSOCIATION	4)	Applicant Address: P O BOX 4555 KWADUKUZA KWA-ZULU NATAL 4450	
5)			nce Holder: NOT APPLICABLE APPLICABLE	6)	Existing Licence Hol NOT APPLICABLE	der Address:
7)	Ту	pe of appli	cation: NEW OPERATING LICENCE	8)	Operating Licence N	umber: NOTAVAILABLE
9)	Ve	hicle Type	: MINIBUS	10)	1 X 22 (SEATED) + 0	(STANDING)
11)	Re	gion: ILEN	IBE			
12.1		Balcomb S and drop p	anger to DarnalFrom Stanger taxi rank at the Street, turn right into Gledowmill Road, turn left bassengers) proceed and turn right, cross a bri s at the corner of Nallah and Samardee Road	into R dge to	102 turn left into D 159 wards Hullet Sugarmill	cross railway bridge (pick
12.2		Balcomb S Zinkwazi, I set of robo	tanger to MandeniFrom Stanger taxi rank at th Street, turn right into Gledowmill Road, turn left Fort Pearson Tugela, turn left to join D 258 pro ts, proceed and turn left into Mandeni taxi ran sing the same route.	to joir	n R102 proceed passing and turn right into P459	Newgeudeland, Darnal, proceed and turn left at the
12.3		right into E Luthuli Stro proceed pa becomes [	anger to PietermaritzburgFrom Stanger taxi ra Balcomb Street, turn left into Cato Street, turn eet, join R74, pass Maphumulo, pass Kransko assing Seven Oak, pass New Hanover procee Dr Chota Motala Road becoming Church Stree gers to Stanger taxi rank using the same route	right ir op and d with et turn	nto Mahtma Ghandi Stre proceed with R74 proce R33 and turn left to Bha	et which becomes Albert eed and turn left into R33 ambatha Road which
12.4		Balcomb S into R66, t pass Hluhl Ophondwe	tanger to ManguziFrom Stanger taxi rank at the Street , turn right into Gledowmill Road, turn lef urn right into R102 to Mthunzini, pass Mtunzin uwe, pass Mkhuze, turn right into P522/1 pass ani and drop off passengers proceed and join F Drop off and pick up passengers and back to S	t into I i , pas s Jozin R22, p	R102 passing Mandini , s Empangeni using R10 i proceed and turn right roceed until Manguzi the	Gingindlovu and turn left 2 join N2 to Mtubatuba into P55/2 proceed to
12.5		Balcomb S picking up into Salt R Dolphin Cr Boulevard Compensa traffic circl using Balli police stati into Stang	anger to Ballito BayFrom Stanger taxi rank at Street , turn right into Gledowmill Road, turn rig and dropping off at Etete proceed to Shakask ock Road cross N2 Freeway proceed pass Siz rescent Road ,join Ocean Drive, join Dolphin C Road proceed and turn into taxi stop next to S ation Beach Road , turn left to join Hawkins Ro e and turn left into Ballito business park ( drop to Drive turn left to join N2 proceed turn left to ion, pass Stanger police station join Albert Lut er taxi rank ( drop off and pick up passengers)	ht into raal ra cani sc crescer par (d ad, lef off an join Sa huli St	R102 pass Ntshawini, I ilway station ( pick and hool, pass Shell garage nt proceed and turn righ rop off and pick up pass t into Ballito Drive pass d pick up passengers) F alt Rock Road, turn righ reet, turn right into Balc	Mellville, Groutville start drop) proceed and turn left pass Salt Rock Hotel ,join t into Compensation Beach sengers), Return using Caltex garage proceed to a Return to Stanger taxi rank t to join R102 pass Umhlali comb Street and turn left
12.6	i	RIGHT IN PASSENG LEFT TO (	ANGER TAXI RANK TURN LEFT INTO BELC TO KING SHAKA STREET TURN LEFT INTO SERS PASS KWANYONGO SPAZA SHOP AT GLENDALE ROAD PASSING NYASENI STOF PICK UP AT RETURN TO STANGER TAXI R	R74 F MAD RE TO	ASS STANGER KEAR UNDUBE AND DROP C EMKHAMBINI STOP A	Seney, drop off of passengers turn .t madundube, drop




40.40	
	TAXI RANK IN THE SAME ROUTE.
	GLEDOW MILL MINI MARKET AND DROP OFF AND PICK UP PASSENGERS AND RETURN TO STANGER
	PASSENGERS TO GLEDOW MINI MARKET AND DROP OFF AND PICK UP PASSENGERS PROCEED TO
	CROSS R102 THEN PROCEED ALONG GLEDOW MILL ROAD PASSING GLEDOW SUGAR MILL DROP OFF

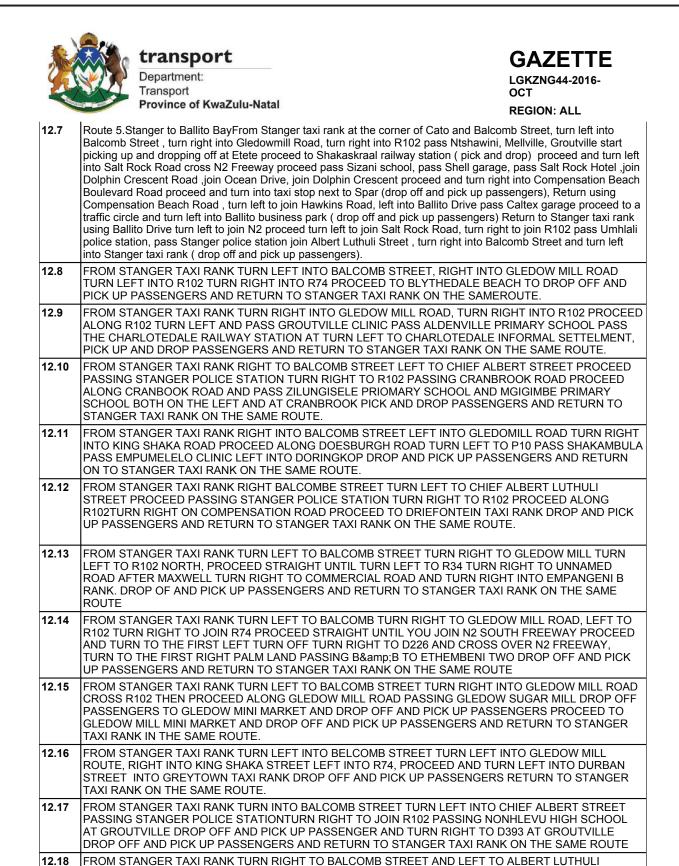
TAXI RANK ON THE SAME ROUTE.
STREET INTO GREYTOWN TAXI RANK DROP OFF AND PICK UP PASSENGERS RETURN TO STANGER
ROUTE, RIGHT INTO KING SHAKA STREET LEFT INTO R74, PROCEED AND TURN LEFT INTO DURBAN
FROM STANGER TAXI RANK TURN LEFT INTO BELGOMB STREET TURN LEFT INTO GLEDOW MILL

 12.17 FROM STANGER TAXI RANK TURN INTO BALCOMB STREET TURN LEFT INTO CHIEF ALBERT STREET PASSING STANGER POLICE STATIONTURN RIGHT TO JOIN R102 PASSING NONHLEVU HIGH SCHOOL AT GROUTVILLE DROP OFF AND PICK UP PASSENGER AND TURN RIGHT TO D393 AT GROUTVILLE DROP OFF AND PICK UP PASSENGERS AND RETURN TO STANGER TAXI RANK ON THE SAME ROUTE
 12.18 FROM STANGER TAXI RANK TURN RIGHT TO BALCOMB STREET AND LEFT TO ALBERT LUTHULI STREET JOIN R102 PROCEED AND TURN RIGHT TO NOKUKHANYA LUTHULI STREET PASS LUTHULI MUSEUM TURN LEFT AT THE T JUNCTION PASS THE GRAVE YARD AT MELANDA TO DROP OF AND

	<b>transport</b> Department:         Transport         Province of KwaZulu-Natal	GAZETTE LGKZNG44-2016- OCT REGION: ALL
12.19	FROM STANGER TAXI RANK RIGHT INTO BALCOMB STREET INTO KING SHAKA PROCEED INTO DOESBURG ROAD, LEFT PICK UP PASSENGERS AND RETURN TO STANGER TAXI RAI	INTO LINDELANI ROAD DROP OFF AND
12.20	FROM STANGER TAXI RANK LEFT ONTO BALCOMB STREET LEFT INTO R102 RIGHT INTO R74 PROCEED TO JOIN N2 NOF PLAZA, PROCEED UNTIL TURN RIGHT TO JOIN TO JOIN R618 RIGHT INTO MTUBATUBA TAXI RANK, DROP OFF AND PICK U THE SAME ROUTE.	RTH FREEWAY PASS MTHUNZINI TOLL
12.21	FROM STANGER TAXI RANK LEFT BALCOMB STREET, TURN RIGHT TO R102 TURN RIGHT INTO NEW GEELERLAND AND I RETURN TO STANGER TYAXI RANK ON THE SAME ROUTE.	
12.22	FROM STANGER TAXI RANK TURN INTO BALCOMB STREET PASSING STANGER POLICE STATION TURN INTO R102 TURN TO NKOBONGO TOWNSHIP DROP OFF AND PICK UP PASSEI RANK ON THE SAME ROUTE.	N RIGHT INTO CEMETERY ROAD PROCEED
12.23	FROM STANGER TAXI RANK TURN RIGHT TO BALCOMB STR STREET PROCEED STANGER PASSING POLICE STATION JO CROSSING AND TURN RIGHT INTO NTSHAWINI AREA THEN I AND PICK PASSENGERS AND RETURN TO STANGER TAXI R	IN R102 TURN RIGHT AT GLEDOW LEFT AT MAGANGA COTTAGE TO DROP
12.24	FROM STANGER TAXI RANK TURN INTO BALCOMB STREET LEFT INTO R102 TURN LEFT TO DARNALL ROAD TURN LEFT NYATHIKAZI DROP OFF AND PICK UP PASSENGER AND RET SAME ROUTE	AND PROCEED NYATHIKAZI PROCEED TO
12.25	FROM STANGER TAXI RANK LEFT TO BALCOMB STREET TU RIGHT TO KING SHAKA ROAD PROCEED ALONG DOESBURG AND DROP OFF PASSENGERS AND RETURN TO STANGER T	ROAD TURN LEFT TO SANSOSI PICK UP
12.26	FROM STANGER TAXI RANK TURN INTO BALCOMB STREET PASSING STANGER POLICE STATION TURN INTO R102 INTO SCHOOL ROAD PROCEED TO NKOBONGO TOWNSHIP DROP RETURN TO STANGER TAXI RANK ON THE SAME ROUTE	SHAKASKRAAL CBD TURN RIGHT INTO
12.27	FROM STANGER TAXI RANK TURN LEFT TO BALCOMB STRE TURN RIGHT INTO KING SHAKA, TURN LEFT INTO MAHATMA STREET ALONG SHAKAVILLE, DROP OFF PASSENGER AND I INTO SHAKAVILLE STREET LEFT TO SCHOOL STREET LEFT NOBAMBA RIGHT TO MFECANE AND DROP OFF AND PICK U STANGER TAXI RANK ON THE SAME ROUTE.	GANDI ROAD TURN RIGHT INTO CATO PICK UP TURN LEFT TO BAUHINIA RIGHT TO MDIMA RIGHT TO MAFAVUKE, RIGHT TO
12.28	FROM STANGER TAXI RANK TURN LEFT TO BALCOMB STRE PROCEED AND TURN RIGHT TO JOIN R102 ALONG R102 TUR CROSSOVER N2 FREEWAY INTO SHEFIELD BEACH ROAD PF OFF PASSENGERS PASSING CBD TO BP GARAGE TO SHEFII PASSENGERS AND RETURN TO STANGER TAXI RANK ON TH	RN LEFT SALT ROCK ROAD AND ROCEED SHEFIELD BEACH ROAD DROP ELD BEACH DROP OFF AND PICK UP
12.29	FROM STANGER TAXI RANK TURN INTO BALCOMB STREET PASSING STANGER POLICE STATION TURN INTO R102 TUR SCHOOL TURN LEFT PROCEED TO SHOMBELA TOWNSHIP D RETURN TO STANGER TAXI RANK ON THE SAME ROUTE	N RIGHT TO ZIHLABATHINI PASSING LLOYD
12.30	FROM STANGER TAXI RANK TURN LEFT INTO BALCOMB STF ROAD TURN LEFT INTO R102 PROCEED TURN LEFT BDWOO HLOMENDLINI TOWNSHIP DROP OF AND PICK UP PASSENG ON THE SAME ROUTE.	D ROAD PASS BP GARAGE PROCEED
12.31	FROM STANGER TAXI RANK TURN INTO BALCOMB STREET PROCEED PASSING STANGER POLICE STATION TURN RIGH TOWNSHIP DROP OFF AND PICK UP PASSENGER AND RETU ROUTE.	T R102 PROCEED TUR4 RIGHT TETE
12.32	FROM STANGER TAXI RANK TURN LEFT TO BALCOMB STRE BEFORE PASSING GROUTVILLE HIGH SCHOOL THEN INTO D DROP OFF AND PICK UP PASSENGERS and RETURN TO STA	226 AT THEMBENI ONE (MJOSTY STOP) TO

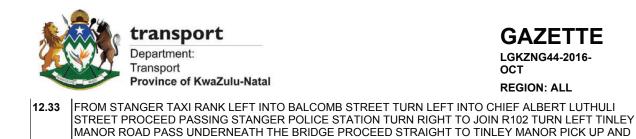


			transport Department: Transport Province of KwaZulu-Natal			GAZETTE LGKZNG44-2016- OCT REGION: ALL
1)	Ар	plication I	Number: APP0081467	2)	Gazette Number: LGk	ZNG44-2016-OCT
3)	١D	<b>NO</b> . 75010	MHLONGO 95500088 STANGER TAXI OWNERS ASSOCIATION	4)	Applicant Address: P O BOX 4555 KWADUKUZA 4450	
5)			nce Holder: NOT APPLICABLE APPLICABLE	6)	Existing Licence Hold NOT APPLICABLE	der Address:
7)	Ту	pe of appl	ication: NEW OPERATING LICENCE	8)	Operating Licence Nu	umber: NOTAVAILABLE
9)	Ve	hicle Type	: MINIBUS	10)	1 X 15 (SEATED) + 0 (	(STANDING)
11)	Re	gion: ILEN	1BE			
12.1		Balcomb S and drop p	tanger to DarnalFrom Stanger taxi rank at the Street, turn right into Gledowmill Road, turn left bassengers) proceed and turn right, cross a bri is at the corner of Nallah and Samardee Road	into R dge to	102 turn left into D 159 wards Hullet Sugarmill o	cross railway bridge (pick
12.2	2	Balcomb S Zinkwazi, set of robo	tanger to MandeniFrom Stanger taxi rank at th Street, turn right into Gledowmill Road, turn left Fort Pearson Tugela, turn left to join D 258 pro ts, proceed and turn left into Mandeni taxi ranl sing the same route.	to joir	R102 proceed passing and turn right into P459	Newgeudeland, Darnal, proceed and turn left at the
12.3		right into E Luthuli Str proceed p becomes I	tanger to PietermaritzburgFrom Stanger taxi ra Balcomb Street, turn left into Cato Street, turn eet, join R74, pass Maphumulo, pass Kransko assing Seven Oak, pass New Hanover procee Dr Chota Motala Road becoming Church Stree gers to Stanger taxi rank using the same route	right ir op and d with et turn	to Mahtma Ghandi Stre proceed with R74 proce R33 and turn left to Bha	et which becomes Albert eed and turn left into R33 mbatha Road which
12.4	ļ	Balcomb S into R66, t pass Hluh Ophondwe	tanger to ManguziFrom Stanger taxi rank at the Street , turn right into Gledowmill Road, turn lef urn right into R102 to Mthunzini, pass Mtunzin luwe, pass Mkhuze, turn right into P522/1 pass eni and drop off passengers proceed and join F Drop off and pick up passengers and back to S	it into F i , pas s Jozin R22, pi	R102 passing Mandini , s Empangeni using R103 i proceed and turn right roceed until Manguzi the	Gingindlovu and turn left 2 join N2 to Mtubatuba into P55/2 proceed to
12.5		Balcomb S picking up into Salt R Dolphin Ci Boulevard Compensa traffic circl using Balli police stat	tanger to Ballito BayFrom Stanger taxi rank at Street , turn right into Gledowmill Road, turn rig and dropping off at Etete proceed to Shakask ock Road cross N2 Freeway proceed pass Siz rescent Road ,join Ocean Drive, join Dolphin C Road proceed and turn into taxi stop next to S ation Beach Road , turn left to join Hawkins Ro e and turn left into Ballito business park ( drop to Drive turn left to join N2 proceed turn left to ion, pass Stanger police station join Albert Lutl er taxi rank ( drop off and pick up passengers)	ht into raal ra zani sc rescer Spar (d ad, lef off an join Sa huli St	R102 pass Ntshawini, M ilway station (pick and o hool, pass Shell garage, ht proceed and turn right rop off and pick up pass t into Ballito Drive pass d pick up passengers) R alt Rock Road, turn right	Mellville, Groutville start drop) proceed and turn left , pass Salt Rock Hotel ,join t into Compensation Beach engers), Return using Caltex garage proceed to a teturn to Stanger taxi rank to join R102 pass Umhlali
12.6	;	RIGHT IN PASSENC LEFT TO	ANGER TAXI RANK TURN LEFT INTO BELC TO KING SHAKA STREET TURN LEFT INTO GERS PASS KWANYONGO SPAZA SHOP AT GLENDALE ROAD PASSING NYASENI STOF PICK UP AT RETURN TO STANGER TAXI R	R74 F MAD RE TO	ASS STANGER KEARS UNDUBE AND DROP O EMKHAMBINI STOP A	Seney, drop off IF Passengers Turn T Madundube, drop



STREET JOIN R102 PROCEED AND TURN RIGHT TO NOKUKHANYA LUTHULI STREET PASS LUTHULI MUSEUM TURN LEFT AT THE T JUNCTION PASS THE GRAVE YARD AT MELANDA TO DROP OF AND

	transport         Department:         Transport         Province of KwaZulu-Natal	GAZETTE LGKZNG44-2016- OCT REGION: ALL
12.19	FROM STANGER TAXI RANK RIGHT INTO BALCOMB STREET LI INTO KING SHAKA PROCEED INTO DOESBURG ROAD, LEFT IN PICK UP PASSENGERS AND RETURN TO STANGER TAXI RANK	TO LINDELANI ROAD DROP OFF AND
12.20	FROM STANGER TAXI RANK LEFT ONTO BALCOMB STREET TU LEFT INTO R102 RIGHT INTO R74 PROCEED TO JOIN N2 NORT PLAZA, PROCEED UNTIL TURN RIGHT TO JOIN TO JOIN R618 T RIGHT INTO MTUBATUBA TAXI RANK, DROP OFF AND PICK UP THE SAME ROUTE.	H FREEWAY PASS MTHUNZINI TOLL FURN LEFT TO INYATHI ROAD AND TURN
12.21	FROM STANGER TAXI RANK LEFT BALCOMB STREET, TURN R RIGHT TO R102 TURN RIGHT INTO NEW GEELERLAND AND DR RETURN TO STANGER TYAXI RANK ON THE SAME ROUTE.	
12.22	FROM STANGER TAXI RANK TURN INTO BALCOMB STREET TU PASSING STANGER POLICE STATION TURN INTO R102 TURN F TO NKOBONGO TOWNSHIP DROP OFF AND PICK UP PASSENG RANK ON THE SAME ROUTE.	RIGHT INTO CEMETERY ROAD PROCEED
12.23	FROM STANGER TAXI RANK TURN RIGHT TO BALCOMB STREE STREET PROCEED STANGER PASSING POLICE STATION JOIN CROSSING AND TURN RIGHT INTO NTSHAWINI AREA THEN LE AND PICK PASSENGERS AND RETURN TO STANGER TAXI RAN	I R102 TURN RIGHT AT GLEDOW EFT AT MAGANGA COTTAGE TO DROP
12.24	FROM STANGER TAXI RANK TURN INTO BALCOMB STREET TU LEFT INTO R102 TURN LEFT TO DARNALL ROAD TURN LEFT A NYATHIKAZI DROP OFF AND PICK UP PASSENGER AND RETUR SAME ROUTE	ND PROCEED NYATHIKAZI PROCEED TO
12.25	FROM STANGER TAXI RANK LEFT TO BALCOMB STREET TURN RIGHT TO KING SHAKA ROAD PROCEED ALONG DOESBURG F AND DROP OFF PASSENGERS AND RETURN TO STANGER TAX	ROAD TURN LEFT TO SANSOSI PICK UP
12.26	FROM STANGER TAXI RANK TURN INTO BALCOMB STREET TU PASSING STANGER POLICE STATION TURN INTO R102 INTO S SCHOOL ROAD PROCEED TO NKOBONGO TOWNSHIP DROP C RETURN TO STANGER TAXI RANK ON THE SAME ROUTE	HAKASKRAAL CBD TURN RIGHT INTO
12.27	FROM STANGER TAXI RANK TURN LEFT TO BALCOMB STREET TURN RIGHT INTO KING SHAKA, TURN LEFT INTO MAHATMA G STREET ALONG SHAKAVILLE, DROP OFF PASSENGER AND PIO INTO SHAKAVILLE STREET LEFT TO SCHOOL STREET LEFT TO NOBAMBA RIGHT TO MFECANE AND DROP OFF AND PICK UP I STANGER TAXI RANK ON THE SAME ROUTE.	GANDI ROAD TURN RIGHT INTO CATO CK UP TURN LEFT TO BAUHINIA RIGHT D MDIMA RIGHT TO MAFAVUKE, RIGHT TO
12.28	FROM STANGER TAXI RANK TURN LEFT TO BALCOMB STREET PROCEED AND TURN RIGHT TO JOIN R102 ALONG R102 TURN CROSSOVER N2 FREEWAY INTO SHEFIELD BEACH ROAD PRO OFF PASSENGERS PASSING CBD TO BP GARAGE TO SHEFIEL PASSENGERS AND RETURN TO STANGER TAXI RANK ON THE	I LEFT SALT ROCK ROAD AND DCEED SHEFIELD BEACH ROAD DROP LD BEACH DROP OFF AND PICK UP
12.29	FROM STANGER TAXI RANK TURN INTO BALCOMB STREET TU PASSING STANGER POLICE STATION TURN INTO R102 TURN SCHOOL TURN LEFT PROCEED TO SHOMBELA TOWNSHIP DR RETURN TO STANGER TAXI RANK ON THE SAME ROUTE	RIGHT TO ZIHLABATHINI PASSING LLOYD
12.30	FROM STANGER TAXI RANK TURN LEFT INTO BALCOMB STRE ROAD TURN LEFT INTO R102 PROCEED TURN LEFT BDWOOD HLOMENDLINI TOWNSHIP DROP OF AND PICK UP PASSENGEF ON THE SAME ROUTE.	ROAD PASS BP GARAGE PROCEED
12.31	FROM STANGER TAXI RANK TURN INTO BALCOMB STREET TO PROCEED PASSING STANGER POLICE STATION TURN RIGHT TOWNSHIP DROP OFF AND PICK UP PASSENGER AND RETUR ROUTE.	R102 PROCEED TUR4 RIGHT TETE
12.32	FROM STANGER TAXI RANK TURN LEFT TO BALCOMB STREET BEFORE PASSING GROUTVILLE HIGH SCHOOL THEN INTO D22 DROP OFF AND PICK UP PASSENGERS and RETURN TO STAN	26 AT THEMBENI ONE (MJOSTY STOP) TO




			transport Department: Transport Province of KwaZulu-Natal		GAZE LGKZNG44- OCT REGION: AL	-2016-
1)	Ap	plication N	Number: APP0081470	2)	Gazette Number: LGKZNG44-2010	6-OCT
3)	ĪD	<b>NO</b> . 75010	MHLONGO 95500088 STANGER TAXI OWNERS ASSOCIATION	4)	Applicant Address: P.O. BOX 4555 KWADUKUZA KWA-ZULU NATAL 4450	
5)			nce Holder: NOT APPLICABLE APPLICABLE	6)	Existing Licence Holder Address NOT APPLICABLE	:
7)	Ту	pe of appli	cation: NEW OPERATING LICENCE	8)	Operating Licence Number: NOT	AVAILABLE
9)	Ve	hicle Type	: MINIBUS	10)	1 X 15 (SEATED) + 0 (STANDING)	)
11)	Re	gion: ILEN	1BE			
12.1		Balcomb S and drop p	tanger to DarnalFrom Stanger taxi rank at the Street, turn right into Gledowmill Road, turn left bassengers) proceed and turn right, cross a bri is at the corner of Nallah and Samardee Road	into R idge to	102 turn left into D 159 cross railway wards Hullet Sugarmill drop off and p	/ bridge (pick
12.2	2	Balcomb S Zinkwazi, I set of robo	tanger to MandeniFrom Stanger taxi rank at th Street, turn right into Gledowmill Road, turn left Fort Pearson Tugela, turn left to join D 258 pro ts, proceed and turn left into Mandeni taxi ran sing the same route.	to joir	R102 proceed passing Newgeudela and turn right into P459 proceed and	and, Darnal, turn left at the
12.3	•	right into E Luthuli Stro proceed pa becomes [	tanger to PietermaritzburgFrom Stanger taxi ra Balcomb Street, turn left into Cato Street, turn eet, join R74, pass Maphumulo, pass Kransko assing Seven Oak, pass New Hanover procee Dr Chota Motala Road becoming Church Stree gers to Stanger taxi rank using the same route	right ir op and d with et turn	to Mahtma Ghandi Street which beca proceed with R74 proceed and turn R33 and turn left to Bhambatha Road	omes Albert left into R33 d which
12.4		Balcomb S into R66, t pass Hluhl Ophondwe	tanger to ManguziFrom Stanger taxi rank at th Street , turn right into Gledowmill Road, turn lef urn right into R102 to Mthunzini, pass Mtunzin luwe, pass Mkhuze, turn right into P522/1 pass eni and drop off passengers proceed and join F Drop off and pick up passengers and back to S	ft into F i , pas s Jozin R22, p	R102 passing Mandini ,Gingindlovu a s Empangeni using R102 join N2 to N i proceed and turn right into P55/2 p roceed until Manguzi then turn right in	and turn left Mtubatuba proceed to
12.5		Balcomb S picking up into Salt R Dolphin Cr Boulevard Compensa traffic circl using Balli police stati into Stang	tanger to Ballito BayFrom Stanger taxi rank at Street , turn right into Gledowmill Road, turn rig and dropping off at Etete proceed to Shakask ock Road cross N2 Freeway proceed pass Siz rescent Road ,join Ocean Drive, join Dolphin C Road proceed and turn into taxi stop next to S ation Beach Road , turn left to join Hawkins Ro e and turn left into Ballito business park ( drop to Drive turn left to join N2 proceed turn left to ion, pass Stanger police station join Albert Luti er taxi rank ( drop off and pick up passengers)	ht into raal ra zani sc crescer Spar (d ad, lef off an join Sa huli St	R102 pass Ntshawini, Mellville, Grou ilway station ( pick and drop) procee hool, pass Shell garage, pass Salt Ro trop off and pick up passengers), Ret t into Ballito Drive pass Caltex garage d pick up passengers) Return to Star alt Rock Road, turn right to join R102 reet, turn right into Balcomb Street a	utville start ed and turn left ock Hotel ,join nsation Beach urn using e proceed to a nger taxi rank pass Umhlali nd turn left
12.6	)	RIGHT IN PASSENG LEFT TO (	ANGER TAXI RANK TURN LEFT INTO BELC TO KING SHAKA STREET TURN LEFT INTO GERS PASS KWANYONGO SPAZA SHOP AT GLENDALE ROAD PASSING NYASENI STOF PICK UP AT RETURN TO STANGER TAXI R	R74 F MAD RE TO	ASS STANGER KEARSENEY, DRC JNDUBE AND DROP OF PASSENG EMKHAMBINI STOP AT MADUNDU	OP OFF GERS TURN



12.17 FROM STANGER TAXI RANK TURN INTO BALCOMB STREET TURN LEFT INTO CHIEF ALBERT STREET PASSING STANGER POLICE STATIONTURN RIGHT TO JOIN R102 PASSING NONHLEVU HIGH SCHOOL AT GROUTVILLE DROP OFF AND PICK UP PASSENGER AND TURN RIGHT TO D393 AT GROUTVILLE DROP OFF AND PICK UP PASSENGERS AND RETURN TO STANGER TAXI RANK ON THE SAME ROUTE
 12.18 FROM STANGER TAXI RANK TURN RIGHT TO BALCOMB STREET AND LEFT TO ALBERT LUTHULI STREET JOIN R102 PROCEED AND TURN RIGHT TO NOKUKHANYA LUTHULI STREET PASS LUTHULI

MUSEUM TURN LEFT AT THE T JUNCTION PASS THE GRAVE YARD AT MELANDA TO DROP OF AND PICK UP PASSENGERS AND RETURN TO STANGER TAXI RANK ON THE SAME ROUTE.

	<b>transport</b> Department:         Transport         Province of KwaZulu-Natal	GAZETTE LGKZNG44-2016- OCT REGION: ALL
12.19	FROM STANGER TAXI RANK RIGHT INTO BALCOMB STREET INTO KING SHAKA PROCEED INTO DOESBURG ROAD, LEFT PICK UP PASSENGERS AND RETURN TO STANGER TAXI RAI	INTO LINDELANI ROAD DROP OFF AND
12.20	FROM STANGER TAXI RANK LEFT ONTO BALCOMB STREET LEFT INTO R102 RIGHT INTO R74 PROCEED TO JOIN N2 NOF PLAZA, PROCEED UNTIL TURN RIGHT TO JOIN TO JOIN R618 RIGHT INTO MTUBATUBA TAXI RANK, DROP OFF AND PICK U THE SAME ROUTE.	RTH FREEWAY PASS MTHUNZINI TOLL
12.21	FROM STANGER TAXI RANK LEFT BALCOMB STREET, TURN RIGHT TO R102 TURN RIGHT INTO NEW GEELERLAND AND I RETURN TO STANGER TYAXI RANK ON THE SAME ROUTE.	
12.22	FROM STANGER TAXI RANK TURN INTO BALCOMB STREET PASSING STANGER POLICE STATION TURN INTO R102 TURN TO NKOBONGO TOWNSHIP DROP OFF AND PICK UP PASSEI RANK ON THE SAME ROUTE.	N RIGHT INTO CEMETERY ROAD PROCEED
12.23	FROM STANGER TAXI RANK TURN RIGHT TO BALCOMB STR STREET PROCEED STANGER PASSING POLICE STATION JO CROSSING AND TURN RIGHT INTO NTSHAWINI AREA THEN I AND PICK PASSENGERS AND RETURN TO STANGER TAXI R	IN R102 TURN RIGHT AT GLEDOW LEFT AT MAGANGA COTTAGE TO DROP
12.24	FROM STANGER TAXI RANK TURN INTO BALCOMB STREET LEFT INTO R102 TURN LEFT TO DARNALL ROAD TURN LEFT NYATHIKAZI DROP OFF AND PICK UP PASSENGER AND RET SAME ROUTE	AND PROCEED NYATHIKAZI PROCEED TO
12.25	FROM STANGER TAXI RANK LEFT TO BALCOMB STREET TU RIGHT TO KING SHAKA ROAD PROCEED ALONG DOESBURG AND DROP OFF PASSENGERS AND RETURN TO STANGER T	ROAD TURN LEFT TO SANSOSI PICK UP
12.26	FROM STANGER TAXI RANK TURN INTO BALCOMB STREET PASSING STANGER POLICE STATION TURN INTO R102 INTO SCHOOL ROAD PROCEED TO NKOBONGO TOWNSHIP DROP RETURN TO STANGER TAXI RANK ON THE SAME ROUTE	SHAKASKRAAL CBD TURN RIGHT INTO
12.27	FROM STANGER TAXI RANK TURN LEFT TO BALCOMB STRE TURN RIGHT INTO KING SHAKA, TURN LEFT INTO MAHATMA STREET ALONG SHAKAVILLE, DROP OFF PASSENGER AND I INTO SHAKAVILLE STREET LEFT TO SCHOOL STREET LEFT NOBAMBA RIGHT TO MFECANE AND DROP OFF AND PICK U STANGER TAXI RANK ON THE SAME ROUTE.	GANDI ROAD TURN RIGHT INTO CATO PICK UP TURN LEFT TO BAUHINIA RIGHT TO MDIMA RIGHT TO MAFAVUKE, RIGHT TO
12.28	FROM STANGER TAXI RANK TURN LEFT TO BALCOMB STRE PROCEED AND TURN RIGHT TO JOIN R102 ALONG R102 TUR CROSSOVER N2 FREEWAY INTO SHEFIELD BEACH ROAD PF OFF PASSENGERS PASSING CBD TO BP GARAGE TO SHEFII PASSENGERS AND RETURN TO STANGER TAXI RANK ON TH	RN LEFT SALT ROCK ROAD AND ROCEED SHEFIELD BEACH ROAD DROP ELD BEACH DROP OFF AND PICK UP
12.29	FROM STANGER TAXI RANK TURN INTO BALCOMB STREET PASSING STANGER POLICE STATION TURN INTO R102 TUR SCHOOL TURN LEFT PROCEED TO SHOMBELA TOWNSHIP D RETURN TO STANGER TAXI RANK ON THE SAME ROUTE	N RIGHT TO ZIHLABATHINI PASSING LLOYD
12.30	FROM STANGER TAXI RANK TURN LEFT INTO BALCOMB STF ROAD TURN LEFT INTO R102 PROCEED TURN LEFT BDWOO HLOMENDLINI TOWNSHIP DROP OF AND PICK UP PASSENG ON THE SAME ROUTE.	D ROAD PASS BP GARAGE PROCEED
12.31	FROM STANGER TAXI RANK TURN INTO BALCOMB STREET PROCEED PASSING STANGER POLICE STATION TURN RIGH TOWNSHIP DROP OFF AND PICK UP PASSENGER AND RETU ROUTE.	T R102 PROCEED TUR4 RIGHT TETE
12.32	FROM STANGER TAXI RANK TURN LEFT TO BALCOMB STRE BEFORE PASSING GROUTVILLE HIGH SCHOOL THEN INTO D DROP OFF AND PICK UP PASSENGERS and RETURN TO STA	226 AT THEMBENI ONE (MJOSTY STOP) TO




			transport Department: Transport Province of KwaZulu-Natal		LG OC	<b>BAZETTE</b> BKZNG44-2016- CT EGION: ALL
1)	Ар	plication N	Number: APP0081474	2)	Gazette Number: LGKZN	NG44-2016-OCT
3)	ID	plicant: V. NO. 80010 sociation:		4)	Applicant Address: P O BOX 4555 KWADUKUZA 4450	
5)			nce Holder: NOT APPLICABLE APPLICABLE	6)	Existing Licence Holder NOT APPLICABLE	Address:
7)	Ту	pe of appl	ication: NEW OPERATING LICENCE	8)	Operating Licence Num	ber: NOTAVAILABLE
9)	Ve	hicle Type	: MINIBUS	10)	1 X 15 (SEATED) + 0 (ST	ANDING)
11)	Re	gion: ILEN	IBE			
12.1		Balcomb S and drop p	tanger to DarnalFrom Stanger taxi rank at the Street, turn right into Gledowmill Road, turn left bassengers) proceed and turn right, cross a bri is at the corner of Nallah and Samardee Road	t into F idge to	102 turn left into D 159 cro wards Hullet Sugarmill dro	ss railway bridge (pick
12.2	2	Route 2.Stanger to MandeniFrom Stanger taxi rank at the corner of Cato and Balcomb Street, turn left into Balcomb Street, turn right into Gledowmill Road, turn left to join R102 proceed passing Newgeudeland, Darnal, Zinkwazi, Fort Pearson Tugela, turn left to join D 258 proceed and turn right into P459 proceed and turn left at the set of robots, proceed and turn left into Mandeni taxi rank, drop off passengers and pick up passengers to Stanger taxi rank using the same route.				
12.3		Route 3.Stanger to PietermaritzburgFrom Stanger taxi rank right at the corner of Cato and Balcomb Street, turn right into Balcomb Street, turn left into Cato Street, turn right into Mahtma Ghandi Street which becomes Albert Luthuli Street, join R74, pass Maphumulo, pass Kranskop and proceed with R74 proceed and turn left into R33 proceed passing Seven Oak, pass New Hanover proceed with R33 and turn left to Bhambatha Road which becomes Dr Chota Motala Road becoming Church Street turn left to Pietermaritzburg taxi rank (drop off and pick up passengers to Stanger taxi rank using the same route.)				
12.4	-	Route 4.Stanger to ManguziFrom Stanger taxi rank at the corner of Cato Street and Balcomb Street, turn left into Balcomb Street, turn right into Gledowmill Road, turn left into R102 passing Mandini ,Gingindlovu and turn left into R66, turn right into R102 to Mthunzini, pass Mtunzini , pass Empangeni using R102 join N2 to Mtubatuba pass Hluhluwe, pass Mkhuze, turn right into P522/1 pass Jozini proceed and turn right into P55/2 proceed to Ophondweni and drop off passengers proceed and join R22, proceed until Manguzi then turn right into Manguzi taxi rank( Drop off and pick up passengers and back to Stanger taxi rank )				
12.5		Route 5.Stanger to Ballito BayFrom Stanger taxi rank at the corner of Cato and Balcomb Street, turn left into Balcomb Street , turn right into Gledowmill Road, turn right into R102 pass Ntshawini, Mellville, Groutville start picking up and dropping off at Etete proceed to Shakaskraal railway station (pick and drop) proceed and turn left into Salt Rock Road cross N2 Freeway proceed pass Sizani school, pass Shell garage, pass Salt Rock Hotel ,join Dolphin Crescent Road ,join Ocean Drive, join Dolphin Crescent proceed and turn right into Compensation Beach Boulevard Road proceed and turn into taxi stop next to Spar (drop off and pick up passengers), Return using Compensation Beach Road , turn left to join Hawkins Road, left into Ballito Drive pass Caltex garage proceed to a traffic circle and turn left into Ballito business park (drop off and pick up passengers) Return to Stanger taxi rank using Ballito Drive turn left to join N2 proceed turn left to join Salt Rock Road, turn right to join R102 pass Umhlali police station, pass Stanger police station join Albert Luthuli Street , turn right into Balcomb Street and turn left into Stanger taxi rank (drop off and pick up passengers).				
12.6	5	RIGHT IN PASSENC LEFT TO	ANGER TAXI RANK TURN LEFT INTO BELC TO KING SHAKA STREET TURN LEFT INTO GERS PASS KWANYONGO SPAZA SHOP AT GLENDALE ROAD PASSING NYASENI STOP PICK UP AT RETURN TO STANGER TAXI R	R74 F MAD RE TO	ASS STANGER KEARSEI UNDUBE AND DROP OF F EMKHAMBINI STOP AT N	NEY, DROP OFF PASSENGERS TURN



12.17 PROMISTANGER TAXERARY TORN INTO BALCOMB STREET TORN LEFT INTO CHIEF ALBERT STREET PASSING STANGER POLICE STATIONTURN RIGHT TO JOIN R102 PASSING NONHLEVU HIGH SCHOOL AT GROUTVILLE DROP OFF AND PICK UP PASSENGER AND TURN RIGHT TO D393 AT GROUTVILLE DROP OFF AND PICK UP PASSENGERS AND RETURN TO STANGER TAXI RANK ON THE SAME ROUTE
 12.18 FROM STANGER TAXI RANK TURN RIGHT TO BALCOMB STREET AND LEFT TO ALBERT LUTHULI STREET JOIN R102 PROCEED AND TURN RIGHT TO NOKUKHANYA LUTHULI STREET PASS LUTHULI MUSEUM TURN LEFT AT THE T JUNCTION PASS THE GRAVE YARD AT MELANDA TO DROP OF AND

	<b>transport</b> Department:         Transport         Province of KwaZulu-Natal	GAZETTE LGKZNG44-2016- OCT REGION: ALL
12.19	FROM STANGER TAXI RANK RIGHT INTO BALCOMB STREET INTO KING SHAKA PROCEED INTO DOESBURG ROAD, LEFT PICK UP PASSENGERS AND RETURN TO STANGER TAXI RAN	INTO LINDELANI ROAD DROP OFF AND
12.20	FROM STANGER TAXI RANK LEFT ONTO BALCOMB STREET LEFT INTO R102 RIGHT INTO R74 PROCEED TO JOIN N2 NOR PLAZA, PROCEED UNTIL TURN RIGHT TO JOIN TO JOIN R618 RIGHT INTO MTUBATUBA TAXI RANK, DROP OFF AND PICK U THE SAME ROUTE.	RTH FREEWAY PASS MTHUNZINI TOLL
12.21	FROM STANGER TAXI RANK LEFT BALCOMB STREET, TURN RIGHT TO R102 TURN RIGHT INTO NEW GEELERLAND AND D RETURN TO STANGER TYAXI RANK ON THE SAME ROUTE.	
12.22	FROM STANGER TAXI RANK TURN INTO BALCOMB STREET PASSING STANGER POLICE STATION TURN INTO R102 TURN TO NKOBONGO TOWNSHIP DROP OFF AND PICK UP PASSEN RANK ON THE SAME ROUTE.	N RIGHT INTO CEMETERY ROAD PROCEED
12.23	FROM STANGER TAXI RANK TURN RIGHT TO BALCOMB STR STREET PROCEED STANGER PASSING POLICE STATION JO CROSSING AND TURN RIGHT INTO NTSHAWINI AREA THEN I AND PICK PASSENGERS AND RETURN TO STANGER TAXI R/	IN R102 TURN RIGHT AT GLEDOW LEFT AT MAGANGA COTTAGE TO DROP
12.24	FROM STANGER TAXI RANK TURN INTO BALCOMB STREET LEFT INTO R102 TURN LEFT TO DARNALL ROAD TURN LEFT NYATHIKAZI DROP OFF AND PICK UP PASSENGER AND RET SAME ROUTE	AND PROCEED NYATHIKAZI PROCEED TO
12.25	FROM STANGER TAXI RANK LEFT TO BALCOMB STREET TUR RIGHT TO KING SHAKA ROAD PROCEED ALONG DOESBURG AND DROP OFF PASSENGERS AND RETURN TO STANGER T	ROAD TURN LEFT TO SANSOSI PICK UP
12.26	FROM STANGER TAXI RANK TURN INTO BALCOMB STREET PASSING STANGER POLICE STATION TURN INTO R102 INTO SCHOOL ROAD PROCEED TO NKOBONGO TOWNSHIP DROP RETURN TO STANGER TAXI RANK ON THE SAME ROUTE	SHAKASKRAAL CBD TURN RIGHT INTO
12.27	FROM STANGER TAXI RANK TURN LEFT TO BALCOMB STRE TURN RIGHT INTO KING SHAKA, TURN LEFT INTO MAHATMA STREET ALONG SHAKAVILLE, DROP OFF PASSENGER AND I INTO SHAKAVILLE STREET LEFT TO SCHOOL STREET LEFT NOBAMBA RIGHT TO MFECANE AND DROP OFF AND PICK UI STANGER TAXI RANK ON THE SAME ROUTE.	GANDI ROAD TURN RIGHT INTO CATO PICK UP TURN LEFT TO BAUHINIA RIGHT TO MDIMA RIGHT TO MAFAVUKE, RIGHT TO
12.28	FROM STANGER TAXI RANK TURN LEFT TO BALCOMB STRE PROCEED AND TURN RIGHT TO JOIN R102 ALONG R102 TUR CROSSOVER N2 FREEWAY INTO SHEFIELD BEACH ROAD PF OFF PASSENGERS PASSING CBD TO BP GARAGE TO SHEFIE PASSENGERS AND RETURN TO STANGER TAXI RANK ON TH	RN LEFT SALT ROCK ROAD AND ROCEED SHEFIELD BEACH ROAD DROP ELD BEACH DROP OFF AND PICK UP
12.29	FROM STANGER TAXI RANK TURN INTO BALCOMB STREET PASSING STANGER POLICE STATION TURN INTO R102 TURI SCHOOL TURN LEFT PROCEED TO SHOMBELA TOWNSHIP D RETURN TO STANGER TAXI RANK ON THE SAME ROUTE	N RIGHT TO ZIHLABATHINI PASSING LLOYD
12.30	FROM STANGER TAXI RANK TURN LEFT INTO BALCOMB STF ROAD TURN LEFT INTO R102 PROCEED TURN LEFT BDWOO HLOMENDLINI TOWNSHIP DROP OF AND PICK UP PASSENG ON THE SAME ROUTE.	D ROAD PASS BP GARAGE PROCEED
12.31	FROM STANGER TAXI RANK TURN INTO BALCOMB STREET PROCEED PASSING STANGER POLICE STATION TURN RIGH TOWNSHIP DROP OFF AND PICK UP PASSENGER AND RETU ROUTE.	T R102 PROCEED TUR4 RIGHT TETE
12.32	FROM STANGER TAXI RANK TURN LEFT TO BALCOMB STRE BEFORE PASSING GROUTVILLE HIGH SCHOOL THEN INTO D DROP OFF AND PICK UP PASSENGERS and RETURN TO STA	226 AT THEMBENI ONE (MJOSTY STOP) TO



		S	<b>transport</b> Department: Transport Province of KwaZulu-Natal				GAZETTE LGKZNG44-2016- OCT REGION: ALL
1)	Applicati	on	Number: APP0081541		2)	Gazette Number: LG	KZNG44-2016-OCT
3)	Applican ID NO. 65	it: N 5012	IC NCOBENI 255327083 : BULWER & DONNYBROOK TA)	XI	4)	Applicant Address: P O BOX 115 DONNYBROOK KWAZULU-NATAL	
5)			ence Holder: NOT APPLICABLE APPLICABLE		6)	3237 <b>Existing Licence Hol</b> NOT APPLICABLE	der Address:
7)	Type of a	ippl	lication: NEW OPERATING LICE	NCE	8)	Operating Licence N	umber: LKNKZN0141924
9) 11)	Vehicle 1 Region: 3	•••	e: MINIBUS ONKE		10)	1 X 21 (SEATED) + 0	(STANDING)
12.1	Route	1					
	Bulwe	r to	Pietrmaritzburg				
	INBO	JNE	D - FORWARD				
	From (Origin): Bulwer ROUTE: MR7, Moses Mabhida (Edendale) Road, Langalibalele (Longmarket) Street, Retief Street, Pietermaritz Street, Havelock Street To (Destination): Baverstock Taxi Terminal-off Pine/Havelock (KPC0037)					Retief Street,	
	OUTE	OU	ND - RETURN				
	From	(Ori	gin): Baverstock Taxi Terminal-off	Pine/Havelo	ck (KF	PC0037)	
			assig: Havelock Street,Pine Street, nation): Bulwer	Moses Mabh	nida(E	dendale) Road, MR7	
12.2	Route	3					
		-	Mission to Distance it-hurs				
			Mission to Pietemaritzburg				
	INBO	JNE	) - FORWARD				
	Route Street	- Ρ , Re	gin): Centecow Mission assing: (D1349, D1345, P427, P42 etief Street,Pietermaritz Street,Hav nation): Baverstock Taxi Terminal-	elock Street		. ,	l,Langalibalele (Longmarket)
	OUTE	OU	ND - RETURN				
	Route D1349	с-Р Э)	gin): Baverstock Taxi Terminal-off assing: Havelock Street,Pine Stree nation): Centecow Mission				7, (P422, P427, D1345,

X		transport Department: Transport Province of KwaZulu-Natal	GAZETTE LGKZNG44-2016- OCT REGION: ALL
12.3	Route 4		
	Bulwer to	Durban	
	Route - Pa Road, Gla To (Destin	gin): Bulwer assing: D782,MR23, MR7, Moses Mabhida (Edendale) Road, Archie Gume dys Manzi (Murray) Road, CB Downes, Market, N3, M13, Old Main Road, ( ation): Durban	
	Route - Pa	ND: gin): Durban assing: N3, Market Road, CB Downes, Gladys Manzi (Murray)Road, aRCH ibhida (Edendale) Road, MR7, MR23,D782	IIE gUMEDE (Newprt),
	To (Destin		
	Restriction	IS:	
		n, only off-loading of passengers is permitted. The loading of passengers in is not permitted.	
12.4	Route 5		
	Bulwer to	Hlanganani	
	INBOUND	-FORWARD	
	ROUTE: N	gin): Bulwer /R23, MR7, D1220, MR7, P419,D1208, return P419, D1208, ation): Hlanganani	
	ОИТВОИ	ND - RETURN	
	Route - Pa	gin): Hlanganani assing: P419, MR7 D1220,return D1220, MR7,MR23 ation) Bulwer	

		transport Department: Transport Province of KwaZulu-Natal	GAZETTE LGKZNG44-2016- OCT REGION: ALL
12.5	Route 6 Bulwer to		
	Route - Pa	: jin): Bulwer issing: MR7, MR23 ation): Ixopo	
	From (Orio Route - Pa	ND; - RETURN gin): Ixopo Issing: MR23,MR7 ation): Bulwer	
12.6	Route 7 Bulwer to	Jnderberg	
	From (Orig Route - Pa To (Dest OUTBOUI From (Orig	ssing: P126,MR7	
12.7	Route 9 Centecow	Mission to Ixopo	
	INBOUND	- FORWARD	
	From (Orig Route - Pa To (Destin	jin): Centecow Mission issing: D1349, D1345, P427,MR8, MR23 ation): Ixopo	
	оитвои		
	From (Oriq Route - Pa To (Destin	jin): Ixopo issing: MR23, MR8,P427,D1345,D1349 ation): Centowow Mission	

	De Tr	ransport epartment: ansport rovince of KwaZulu-Natal		GAZETTE LGKZNG44-2016- OCT REGION: ALL		
1)	Application Nur	nber: APP0081557	2)	Gazette Number: LGKZNG44-2016-OCT		
3)	Applicant: VJ DI ID NO. 80010455 Association: ST		4)	Applicant Address: P O BOX 4555 KWADUKUZA 4450		
5)	Existing Licence ID NO. NOT APP	e Holder: NOT APPLICABLE PLICABLE	6)	Existing Licence Holder Address: NOT APPLICABLE		
7)	Type of applicat	tion: NEW OPERATING LICENCE	8)	Operating Licence Number: NOTAVAILABLE		
9)	Vehicle Type: M	IINIBUS	10)	1 X 15 (SEATED) + 0 (STANDING)		
11)	Region: ILEMBE					
12.1	Balcomb Stre and drop pase	et, turn right into Gledowmill Road, turn left	into F dge to	r of Cato Street and Balcomb Street, turn left into R102 turn left into D 159 cross railway bridge (pick owards Hullet Sugarmill drop off and pick up rnal.		
12.2	Route 2.Stanger to MandeniFrom Stanger taxi rank at the corner of Cato and Balcomb Street, turn left into Balcomb Street, turn right into Gledowmill Road, turn left to join R102 proceed passing Newgeudeland, Darnal, Zinkwazi, Fort Pearson Tugela, turn left to join D 258 proceed and turn right into P459 proceed and turn left at the set of robots, proceed and turn left into Mandeni taxi rank, drop off passengers and pick up passengers to Stanger taxi rank using the same route.					
12.3	right into Balc Luthuli Street proceed pass becomes Dr (					
12.4	Route 4.Stanger to ManguziFrom Stanger taxi rank at the corner of Cato Street and Balcomb Street, turn left into Balcomb Street, turn right into Gledownill Road, turn left into R102 passing Mandini ,Gingindlovu and turn left into R66, turn right into R102 to Mthunzini, pass Mthunzini , pass Empangeni using R102 join N2 to Mtubatuba pass Hluhluwe, pass Mkhuze, turn right into P522/1 pass Jozini proceed and turn right into P55/2 proceed to Ophondweni and drop off passengers proceed and join R22, proceed until Manguzi then turn right into Manguzi taxi rank( Drop off and pick up passengers and back to Stanger taxi rank )					
12.5	Route 5.Stanger to Ballito BayFrom Stanger taxi rank at the corner of Cato and Balcomb Street, turn left into Balcomb Street, turn right into Gledowmill Road, turn right into R102 pass Ntshawini, Mellville, Groutville start picking up and dropping off at Etete proceed to Shakaskraal railway station ( pick and drop) proceed and turn left into Salt Rock Road cross N2 Freeway proceed pass Sizani school, pass Shell garage, pass Salt Rock Hotel ,join Dolphin Crescent Road ,join Ocean Drive, join Dolphin Crescent proceed and turn right into Compensation Beach Boulevard Road proceed and turn into taxi stop next to Spar (drop off and pick up passengers), Return using Compensation Beach Road , turn left to join Hawkins Road, left into Ballito Drive pass Caltex garage proceed to a traffic circle and turn left into Ballito business park ( drop off and pick up passengers) Return to Stanger taxi rank using Ballito Drive turn left to join N2 proceed turn left to join Salt Rock Road, turn right to join R102 pass Umhlali police station, pass Stanger police station join Albert Luthuli Street , turn right into Balcomb Street and turn left into Stanger taxi rank ( drop off and pick up passengers).					
12.6	RIGHT INTO PASSENGER LEFT TO GLE	KING SHAKA STREET TURN LEFT INTO RS PASS KWANYONGO SPAZA SHOP AT	R74 F MAD RE TO	STREET TURN LEFT TO GLEDOW MILL TURN PASS STANGER KEARSENEY, DROP OFF DUNDUBE AND DROP OF PASSENGERS TURN DEMKHAMBINI STOP AT MADUNDUBE, DROP ON THE SAME ROUTE.		



## transport

Department: Transport **Province of KwaZulu-Natal** 



OCT REGION: ALL

12.7	Route 5.Stanger to Ballito BayFrom Stanger taxi rank at the corner of Cato and Balcomb Street, turn left into Balcomb Street, turn right into Gledowmill Road, turn right into R102 pass Ntshawini, Mellville, Groutville start picking up and dropping off at Etete proceed to Shakaskraal railway station (pick and drop) proceed and turn left into Salt Rock Road cross N2 Freeway proceed pass Sizani school, pass Shell garage, pass Salt Rock Hotel ,join Dolphin Crescent Road ,join Ocean Drive, join Dolphin Crescent proceed and turn right into Compensation Beach Boulevard Road proceed and turn left to join Hawkins Road, left into Ballito Drive pass Caltex garage proceed to a traffic circle and turn left into Ballito business park (drop off and pick up passengers) Return to Stanger taxi rank using Ballito Drive turn left to join N2 proceed turn left to join Salt Rock Road, turn right to join R102 pass Umhlali police station, pass Stanger police station join Albert Luthuli Street, turn right into Balcomb Street and turn left into Stanger taxi rank (drop off and pick up passengers).
12.8	FROM STANGER TAXI RANK TURN LEFT INTO BALCOMB STREET, RIGHT INTO GLEDOW MILL ROAD TURN LEFT INTO R102 TURN RIGHT INTO R74 PROCEED TO BLYTHEDALE BEACH TO DROP OFF AND PICK UP PASSENGERS AND RETURN TO STANGER TAXI RANK ON THE SAMEROUTE.
12.9	FROM STANGER TAXI RANK TURN RIGHT INTO GLEDOW MILL ROAD, TURN RIGHT INTO R102 PROCEED ALONG R102 TURN LEFT AND PASS GROUTVILLE CLINIC PASS ALDENVILLE PRIMARY SCHOOL PASS THE CHARLOTEDALE RAILWAY STATION AT TURN LEFT TO CHARLOTEDALE INFORMAL SETTELMENT, PICK UP AND DROP PASSENGERS AND RETURN TO STANGER TAXI RANK ON THE SAME ROUTE.
12.10	FROM STANGER TAXI RANK RIGHT TO BALCOMB STREET LEFT TO CHIEF ALBERT STREET PROCEED PASSING STANGER POLICE STATION TURN RIGHT TO R102 PASSING CRANBROOK ROAD PROCEED ALONG CRANBOOK ROAD AND PASS ZILUNGISELE PRIOMARY SCHOOL AND MGIGIMBE PRIMARY SCHOOL BOTH ON THE LEFT AND AT CRANBROOK PICK AND DROP PASSENGERS AND RETURN TO STANGER TAXI RANK ON THE SAME ROUTE.
12.11	FROM STANGER TAXI RANK RIGHT INTO BALCOMB STREET LEFT INTO GLEDOMILL ROAD TURN RIGHT INTO KING SHAKA ROAD PROCEED ALONG DOESBURGH ROAD TURN LEFT TO P10 PASS SHAKAMBULA PASS EMPUMELELO CLINIC LEFT INTO DORINGKOP DROP AND PICK UP PASSENGERS AND RETURN ON TO STANGER TAXI RANK ON THE SAME ROUTE.
12.12	FROM STANGER TAXI RANK RIGHT BALCOMBE STREET TURN LEFT TO CHIEF ALBERT LUTHULI STREET PROCEED PASSING STANGER POLICE STATION TURN RIGHT TO R102 PROCEED ALONG R102TURN RIGHT ON COMPENSATION ROAD PROCEED TO DRIEFONTEIN TAXI RANK DROP AND PICK UP PASSENGERS AND RETURN TO STANGER TAXI RANK ON THE SAME ROUTE.
12.13	FROM STANGER TAXI RANK TURN LEFT TO BALCOMB STREET TURN RIGHT TO GLEDOW MILL TURN LEFT TO R102 NORTH, PROCEED STRAIGHT UNTIL TURN LEFT TO R34 TURN RIGHT TO UNNAMED ROAD AFTER MAXWELL TURN RIGHT TO COMMERCIAL ROAD AND TURN RIGHT INTO EMPANGENI B RANK. DROP OF AND PICK UP PASSENGERS AND RETURN TO STANGER TAXI RANK ON THE SAME ROUTE
12.14	FROM STANGER TAXI RANK TURN LEFT TO BALCOMB TURN RIGHT TO GLEDOW MILL ROAD, LEFT TO R102 TURN RIGHT TO JOIN R74 PROCEED STRAIGHT UNTIL YOU JOIN N2 SOUTH FREEWAY PROCEED AND TURN TO THE FIRST LEFT TURN OFF TURN RIGHT TO D226 AND CROSS OVER N2 FREEWAY, TURN TO THE FIRST RIGHT PALM LAND PASSING B&B TO ETHEMBENI TWO DROP OFF AND PICK UP PASSENGERS AND RETURN TO STANGER TAXI RANK ON THE SAME ROUTE
12.15	FROM STANGER TAXI RANK TURN LEFT TO BALCOMB STREET TURN RIGHT INTO GLEDOW MILL ROAD CROSS R102 THEN PROCEED ALONG GLEDOW MILL ROAD PASSING GLEDOW SUGAR MILL DROP OFF PASSENGERS TO GLEDOW MINI MARKET AND DROP OFF AND PICK UP PASSENGERS PROCEED TO GLEDOW MILL MINI MARKET AND DROP OFF AND PICK UP PASSENGERS AND RETURN TO STANGER TAXI RANK IN THE SAME ROUTE.
12.16	FROM STANGER TAXI RANK TURN LEFT INTO BELCOMB STREET TURN LEFT INTO GLEDOW MILL ROUTE, RIGHT INTO KING SHAKA STREET LEFT INTO R74, PROCEED AND TURN LEFT INTO DURBAN STREET INTO GREYTOWN TAXI RANK DROP OFF AND PICK UP PASSENGERS RETURN TO STANGER TAXI RANK ON THE SAME ROUTE.
12.17	FROM STANGER TAXI RANK TURN INTO BALCOMB STREET TURN LEFT INTO CHIEF ALBERT STREET PASSING STANGER POLICE STATIONTURN RIGHT TO JOIN R102 PASSING NONHLEVU HIGH SCHOOL AT GROUTVILLE DROP OFF AND PICK UP PASSENGER AND TURN RIGHT TO D393 AT GROUTVILLE DROP OFF AND PICK UP PASSENGERS AND RETURN TO STANGER TAXI RANK ON THE SAME ROUTE
12.18	FROM STANGER TAXI RANK TURN RIGHT TO BALCOMB STREET AND LEFT TO ALBERT LUTHULI STREET JOIN R102 PROCEED AND TURN RIGHT TO NOKUKHANYA LUTHULI STREET PASS LUTHULI MUSEUM TURN LEFT AT THE T JUNCTION PASS THE GRAVE YARD AT MELANDA TO DROP OF AND PICK UP PASSENGERS AND RETURN TO STANGER TAXI RANK ON THE SAME ROUTE.

	transport         Department:         Transport         Province of KwaZulu-Natal	GAZETTE LGKZNG44-2016- OCT REGION: ALL
12.19	FROM STANGER TAXI RANK RIGHT INTO BALCOMB STREET LE INTO KING SHAKA PROCEED INTO DOESBURG ROAD, LEFT INT PICK UP PASSENGERS AND RETURN TO STANGER TAXI RANK	TO LINDELANI ROAD DROP OFF AND
12.20	FROM STANGER TAXI RANK LEFT ONTO BALCOMB STREET TU LEFT INTO R102 RIGHT INTO R74 PROCEED TO JOIN N2 NORTH PLAZA, PROCEED UNTIL TURN RIGHT TO JOIN TO JOIN R618 T RIGHT INTO MTUBATUBA TAXI RANK, DROP OFF AND PICK UP THE SAME ROUTE.	H FREEWAY PASS MTHUNZINI TOLL URN LEFT TO INYATHI ROAD AND TURN
12.21	FROM STANGER TAXI RANK LEFT BALCOMB STREET, TURN RI RIGHT TO R102 TURN RIGHT INTO NEW GEELERLAND AND DRI RETURN TO STANGER TYAXI RANK ON THE SAME ROUTE.	GHT TO GLEDOW MILL ROAD TURN OP OFF AND PICK UP PASSENGERS AND
12.22	FROM STANGER TAXI RANK TURN INTO BALCOMB STREET TU PASSING STANGER POLICE STATION TURN INTO R102 TURN R TO NKOBONGO TOWNSHIP DROP OFF AND PICK UP PASSENG RANK ON THE SAME ROUTE.	RIGHT INTO CEMETERY ROAD PROCEED
12.23	FROM STANGER TAXI RANK TURN RIGHT TO BALCOMB STREE STREET PROCEED STANGER PASSING POLICE STATION JOIN CROSSING AND TURN RIGHT INTO NTSHAWINI AREA THEN LEI AND PICK PASSENGERS AND RETURN TO STANGER TAXI RAN	R102 TURN RIGHT AT GLEDOW FT AT MAGANGA COTTAGE TO DROP
12.24	FROM STANGER TAXI RANK TURN INTO BALCOMB STREET TU LEFT INTO R102 TURN LEFT TO DARNALL ROAD TURN LEFT AN NYATHIKAZI DROP OFF AND PICK UP PASSENGER AND RETUR SAME ROUTE	ND PROCEED NYATHIKAZI PROCEED TO
12.25	FROM STANGER TAXI RANK LEFT TO BALCOMB STREET TURN RIGHT TO KING SHAKA ROAD PROCEED ALONG DOESBURG R AND DROP OFF PASSENGERS AND RETURN TO STANGER TAX	OAD TURN LEFT TO SANSOSI PICK UP
12.26	FROM STANGER TAXI RANK TURN INTO BALCOMB STREET TU PASSING STANGER POLICE STATION TURN INTO R102 INTO SI SCHOOL ROAD PROCEED TO NKOBONGO TOWNSHIP DROP O RETURN TO STANGER TAXI RANK ON THE SAME ROUTE	HAKASKRAAL CBD TURN RIGHT INTO
12.27	FROM STANGER TAXI RANK TURN LEFT TO BALCOMB STREET TURN RIGHT INTO KING SHAKA, TURN LEFT INTO MAHATMA G, STREET ALONG SHAKAVILLE, DROP OFF PASSENGER AND PIC INTO SHAKAVILLE STREET LEFT TO SCHOOL STREET LEFT TO NOBAMBA RIGHT TO MFECANE AND DROP OFF AND PICK UP F STANGER TAXI RANK ON THE SAME ROUTE.	ANDI ROAD TURN RIGHT INTO CATO CK UP TURN LEFT TO BAUHINIA RIGHT MDIMA RIGHT TO MAFAVUKE, RIGHT TO
12.28	FROM STANGER TAXI RANK TURN LEFT TO BALCOMB STREET PROCEED AND TURN RIGHT TO JOIN R102 ALONG R102 TURN CROSSOVER N2 FREEWAY INTO SHEFIELD BEACH ROAD PRO OFF PASSENGERS PASSING CBD TO BP GARAGE TO SHEFIELI PASSENGERS AND RETURN TO STANGER TAXI RANK ON THE	LEFT SALT ROCK ROAD AND CEED SHEFIELD BEACH ROAD DROP D BEACH DROP OFF AND PICK UP
12.29	FROM STANGER TAXI RANK TURN INTO BALCOMB STREET TU PASSING STANGER POLICE STATION TURN INTO R102 TURN F SCHOOL TURN LEFT PROCEED TO SHOMBELA TOWNSHIP DRO RETURN TO STANGER TAXI RANK ON THE SAME ROUTE	RIGHT TO ZIHLABATHINI PASSING LLOYD
12.30	FROM STANGER TAXI RANK TURN LEFT INTO BALCOMB STREE ROAD TURN LEFT INTO R102 PROCEED TURN LEFT BDWOOD I HLOMENDLINI TOWNSHIP DROP OF AND PICK UP PASSENGER ON THE SAME ROUTE.	ROAD PASS BP GARAGE PROCEED
12.31	FROM STANGER TAXI RANK TURN INTO BALCOMB STREET TU PROCEED PASSING STANGER POLICE STATION TURN RIGHT F TOWNSHIP DROP OFF AND PICK UP PASSENGER AND RETURN ROUTE.	R102 PROCEED TUR4 RIGHT TETE
12.32	FROM STANGER TAXI RANK TURN LEFT TO BALCOMB STREET BEFORE PASSING GROUTVILLE HIGH SCHOOL THEN INTO D22 DROP OFF AND PICK UP PASSENGERS and RETURN TO STAND	6 AT THEMBENI ONE (MJOSTY STOP) TO



## transport

Department: Transport **Province of KwaZulu-Natal** 



OCT REGION: ALL

12.33 FROM STANGER TAXI RANK LEFT INTO BALCOMB STREET TURN LEFT INTO CHIEF ALBERT LUTHULI STREET PROCEED PASSING STANGER POLICE STATION TURN RIGHT TO JOIN R102 TURN LEFT TINLEY MANOR ROAD PASS UNDERNEATH THE BRIDGE PROCEED STRAIGHT TO TINLEY MANOR PICK UP AND DROP OFF AND PICK UP PASSENGERS AND RETURN TO STANGER TAXI RANK ON THE SAME ROUTE.

		transport Department: Transport Province of KwaZulu-Natal		GAZETTE LGKZNG44-2016- OCT REGION: ALL	
1)	Application I	Number: APP0081667	2)	Gazette Number: LGKZNG44-2016-OCT	
3)	Applicant: V. ID NO. 80010 Association:		4)	Applicant Address: P O BOX 4555 KWADUKUZA 4450	
5)	Existing Lice ID NO. NOT A	ence Holder: NOT APPLICABLE APPLICABLE	6)	Existing Licence Holder Address: NOT APPLICABLE	
7)	Type of appl	ication: NEW OPERATING LICENCE	8)	Operating Licence Number: NOTAVAILABLE	
9)	Vehicle Type	: MINIBUS	10)	1 X 14 (SEATED) + 0 (STANDING)	
11)	Region: ILEN	ЛВЕ			
12.1	Balcomb S and drop p		into F dge to		
12.2	Route 2.Stanger to MandeniFrom Stanger taxi rank at the corner of Cato and Balcomb Street, turn left into Balcomb Street, turn right into Gledowmill Road, turn left to join R102 proceed passing Newgeudeland, Darnal, Zinkwazi, Fort Pearson Tugela, turn left to join D 258 proceed and turn right into P459 proceed and turn left at the set of robots, proceed and turn left into Mandeni taxi rank, drop off passengers and pick up passengers to Stanger taxi rank using the same route.				
12.3					
12.4	Route 4.Stanger to ManguziFrom Stanger taxi rank at the corner of Cato Street and Balcomb Street, turn left into Balcomb Street, turn right into Gledowmill Road, turn left into R102 passing Mandini ,Gingindlovu and turn left into R66, turn right into R102 to Mthunzini, pass Mtunzini , pass Empangeni using R102 join N2 to Mtubatuba pass Hluhluwe, pass Mkhuze, turn right into P52/1 pass Jozini proceed and turn right into P55/2 proceed to Ophondweni and drop off passengers proceed and join R22, proceed until Manguzi then turn right into Manguzi taxi rank (Drop off and pick up passengers and back to Stanger taxi rank )				
12.5	Route 5.Stanger to Ballito BayFrom Stanger taxi rank at the corner of Cato and Balcomb Street, turn left into Balcomb Street, turn right into Gledowmill Road, turn right into R102 pass Ntshawini, Mellville, Groutville start picking up and dropping off at Etete proceed to Shakaskraal railway station ( pick and drop) proceed and turn left into Salt Rock Road cross N2 Freeway proceed pass Sizani school, pass Shell garage, pass Salt Rock Hotel ,join Dolphin Crescent Road ,join Ocean Drive, join Dolphin Crescent proceed and turn right into Compensation Beach Boulevard Road proceed and turn into taxi stop next to Spar (drop off and pick up passengers), Return using Compensation Beach Road , turn left to join Hawkins Road, left into Ballito Drive pass Caltex garage proceed to a traffic circle and turn left into Ballito business park ( drop off and pick up passengers) Return to Stanger taxi rank using Ballito Drive turn left to join N2 proceed turn left to join Salt Rock Road, turn right to join R102 pass Umhlali police station, pass Stanger police station join Albert Luthuli Street , turn right into Balcomb Street and turn left into Stanger taxi rank ( drop off and pick up passengers).				
12.6	RIGHT IN PASSENG LEFT TO	TO KING SHAKA STREET TURN LEFT INTO GERS PASS KWANYONGO SPAZA SHOP AT	R74 F MAD RE TO	UNDUBE AND DROP OF PASSENGERS TURN EMKHAMBINI STOP AT MADUNDUBE, DROP	



## transport

Department: Transport **Province of KwaZulu-Natal** 



OCT REGION: ALL

	REGION: ALL
12.7	Route 5.Stanger to Ballito BayFrom Stanger taxi rank at the corner of Cato and Balcomb Street, turn left into Balcomb Street , turn right into Gledowmill Road, turn right into R102 pass Ntshawini, Mellville, Groutville start picking up and dropping off at Etete proceed to Shakaskraal railway station ( pick and drop) proceed and turn left into Salt Rock Road cross N2 Freeway proceed pass Sizani school, pass Shell garage, pass Salt Rock Hotel ,join Dolphin Crescent Road ,join Ocean Drive, join Dolphin Crescent proceed and turn right into Compensation Beach Boulevard Road proceed and turn into taxi stop next to Spar (drop off and pick up passengers), Return using Compensation Beach Road , turn left to join Hawkins Road, left into Ballito Drive pass Caltex garage proceed to a traffic circle and turn left into Ballito business park ( drop off and pick up passengers) Return to Stanger taxi rank using Ballito Drive turn left to join N2 proceed turn left to join Salt Rock Road, turn right to join R102 pass Umhlali police station, pass Stanger police station join Albert Luthuli Street , turn right into Balcomb Street and turn left into Stanger taxi rank ( drop off and pick up passengers).
12.8	FROM STANGER TAXI RANK TURN LEFT INTO BALCOMB STREET, RIGHT INTO GLEDOW MILL ROAD TURN LEFT INTO R102 TURN RIGHT INTO R74 PROCEED TO BLYTHEDALE BEACH TO DROP OFF AND PICK UP PASSENGERS AND RETURN TO STANGER TAXI RANK ON THE SAMEROUTE.
12.9	FROM STANGER TAXI RANK TURN RIGHT INTO GLEDOW MILL ROAD, TURN RIGHT INTO R102 PROCEED ALONG R102 TURN LEFT AND PASS GROUTVILLE CLINIC PASS ALDENVILLE PRIMARY SCHOOL PASS THE CHARLOTEDALE RAILWAY STATION AT TURN LEFT TO CHARLOTEDALE INFORMAL SETTELMENT, PICK UP AND DROP PASSENGERS AND RETURN TO STANGER TAXI RANK ON THE SAME ROUTE.
12.10	FROM STANGER TAXI RANK RIGHT TO BALCOMB STREET LEFT TO CHIEF ALBERT STREET PROCEED PASSING STANGER POLICE STATION TURN RIGHT TO R102 PASSING CRANBROOK ROAD PROCEED ALONG CRANBOOK ROAD AND PASS ZILUNGISELE PRIOMARY SCHOOL AND MGIGIMBE PRIMARY SCHOOL BOTH ON THE LEFT AND AT CRANBROOK PICK AND DROP PASSENGERS AND RETURN TO STANGER TAXI RANK ON THE SAME ROUTE.
12.11	FROM STANGER TAXI RANK RIGHT INTO BALCOMB STREET LEFT INTO GLEDOMILL ROAD TURN RIGHT INTO KING SHAKA ROAD PROCEED ALONG DOESBURGH ROAD TURN LEFT TO P10 PASS SHAKAMBULA PASS EMPUMELELO CLINIC LEFT INTO DORINGKOP DROP AND PICK UP PASSENGERS AND RETURN ON TO STANGER TAXI RANK ON THE SAME ROUTE.
12.12	FROM STANGER TAXI RANK RIGHT BALCOMBE STREET TURN LEFT TO CHIEF ALBERT LUTHULI STREET PROCEED PASSING STANGER POLICE STATION TURN RIGHT TO R102 PROCEED ALONG R102TURN RIGHT ON COMPENSATION ROAD PROCEED TO DRIEFONTEIN TAXI RANK DROP AND PICK UP PASSENGERS AND RETURN TO STANGER TAXI RANK ON THE SAME ROUTE.
12.13	FROM STANGER TAXI RANK TURN LEFT TO BALCOMB STREET TURN RIGHT TO GLEDOW MILL TURN LEFT TO R102 NORTH, PROCEED STRAIGHT UNTIL TURN LEFT TO R34 TURN RIGHT TO UNNAMED ROAD AFTER MAXWELL TURN RIGHT TO COMMERCIAL ROAD AND TURN RIGHT INTO EMPANGENI B RANK. DROP OF AND PICK UP PASSENGERS AND RETURN TO STANGER TAXI RANK ON THE SAME ROUTE
12.14	FROM STANGER TAXI RANK TURN LEFT TO BALCOMB TURN RIGHT TO GLEDOW MILL ROAD, LEFT TO R102 TURN RIGHT TO JOIN R74 PROCEED STRAIGHT UNTIL YOU JOIN N2 SOUTH FREEWAY PROCEED AND TURN TO THE FIRST LEFT TURN OFF TURN RIGHT TO D226 AND CROSS OVER N2 FREEWAY, TURN TO THE FIRST RIGHT PALM LAND PASSING B&B TO ETHEMBENI TWO DROP OFF AND PICK UP PASSENGERS AND RETURN TO STANGER TAXI RANK ON THE SAME ROUTE
12.15	FROM STANGER TAXI RANK TURN LEFT TO BALCOMB STREET TURN RIGHT INTO GLEDOW MILL ROAD CROSS R102 THEN PROCEED ALONG GLEDOW MILL ROAD PASSING GLEDOW SUGAR MILL DROP OFF PASSENGERS TO GLEDOW MINI MARKET AND DROP OFF AND PICK UP PASSENGERS PROCEED TO GLEDOW MILL MINI MARKET AND DROP OFF AND PICK UP PASSENGERS AND RETURN TO STANGER TAXI RANK IN THE SAME ROUTE.
12.16	FROM STANGER TAXI RANK TURN LEFT INTO BELCOMB STREET TURN LEFT INTO GLEDOW MILL ROUTE, RIGHT INTO KING SHAKA STREET LEFT INTO R74, PROCEED AND TURN LEFT INTO DURBAN STREET INTO GREYTOWN TAXI RANK DROP OFF AND PICK UP PASSENGERS RETURN TO STANGER TAXI RANK ON THE SAME ROUTE.
12.17	FROM STANGER TAXI RANK TURN INTO BALCOMB STREET TURN LEFT INTO CHIEF ALBERT STREET PASSING STANGER POLICE STATIONTURN RIGHT TO JOIN R102 PASSING NONHLEVU HIGH SCHOOL AT GROUTVILLE DROP OFF AND PICK UP PASSENGER AND TURN RIGHT TO D393 AT GROUTVILLE DROP OFF AND PICK UP PASSENGERS AND RETURN TO STANGER TAXI RANK ON THE SAME ROUTE
12.18	FROM STANGER TAXI RANK TURN RIGHT TO BALCOMB STREET AND LEFT TO ALBERT LUTHULI STREET JOIN R102 PROCEED AND TURN RIGHT TO NOKUKHANYA LUTHULI STREET PASS LUTHULI MUSEUM TURN LEFT AT THE T JUNCTION PASS THE GRAVE YARD AT MELANDA TO DROP OF AND PICK UP PASSENGERS AND RETURN TO STANGER TAXI RANK ON THE SAME ROUTE.

	transport Department: Transport	GAZETTE LGKZNG44-2016- OCT
- Store	Province of KwaZulu-Natal	REGION: ALL
12.19	FROM STANGER TAXI RANK RIGHT INTO BALCOMB ST INTO KING SHAKA PROCEED INTO DOESBURG ROAD, PICK UP PASSENGERS AND RETURN TO STANGER TA	LEFT INTO LINDELANI ROAD DROP OFF AND
12.20	FROM STANGER TAXI RANK LEFT ONTO BALCOMB ST LEFT INTO R102 RIGHT INTO R74 PROCEED TO JOIN N PLAZA, PROCEED UNTIL TURN RIGHT TO JOIN TO JOII RIGHT INTO MTUBATUBA TAXI RANK, DROP OFF AND THE SAME ROUTE.	2 NORTH FREEWAY PASS MTHUNZINI TOLL N R618 TURN LEFT TO INYATHI ROAD AND TURN
12.21	FROM STANGER TAXI RANK LEFT BALCOMB STREET, RIGHT TO R102 TURN RIGHT INTO NEW GEELERLAND RETURN TO STANGER TYAXI RANK ON THE SAME RO	AND DROP OFF AND PICK UP PASSENGERS AND
12.22	FROM STANGER TAXI RANK TURN INTO BALCOMB STI PASSING STANGER POLICE STATION TURN INTO R102 TO NKOBONGO TOWNSHIP DROP OFF AND PICK UP P RANK ON THE SAME ROUTE.	2 TURN RIGHT INTO CEMETERY ROAD PROCEED
12.23	FROM STANGER TAXI RANK TURN RIGHT TO BALCOM STREET PROCEED STANGER PASSING POLICE STATI CROSSING AND TURN RIGHT INTO NTSHAWINI AREA AND PICK PASSENGERS AND RETURN TO STANGER T	ON JOIN R102 TURN RIGHT AT GLEDOW THEN LEFT AT MAGANGA COTTAGE TO DROP
12.24	FROM STANGER TAXI RANK TURN INTO BALCOMB STI LEFT INTO R102 TURN LEFT TO DARNALL ROAD TURN NYATHIKAZI DROP OFF AND PICK UP PASSENGER AN SAME ROUTE	LEFT AND PROCEED NYATHIKAZI PROCEED TO
12.25	FROM STANGER TAXI RANK LEFT TO BALCOMB STRE RIGHT TO KING SHAKA ROAD PROCEED ALONG DOES AND DROP OFF PASSENGERS AND RETURN TO STAN	BURG ROAD TURN LEFT TO SANSOSI PICK UP
12.26	FROM STANGER TAXI RANK TURN INTO BALCOMB STI PASSING STANGER POLICE STATION TURN INTO R102 SCHOOL ROAD PROCEED TO NKOBONGO TOWNSHIP RETURN TO STANGER TAXI RANK ON THE SAME ROU	2 INTO SHAKASKRAAL CBD TURN RIGHT INTO DROP OFF AND PICK UP PASSENGER AND
12.27	FROM STANGER TAXI RANK TURN LEFT TO BALCOMB TURN RIGHT INTO KING SHAKA, TURN LEFT INTO MAH STREET ALONG SHAKAVILLE, DROP OFF PASSENGER INTO SHAKAVILLE STREET LEFT TO SCHOOL STREET NOBAMBA RIGHT TO MFECANE AND DROP OFF AND F STANGER TAXI RANK ON THE SAME ROUTE.	IATMA GANDI ROAD TURN RIGHT INTO CATO AND PICK UP TURN LEFT TO BAUHINIA RIGHT LEFT TO MDIMA RIGHT TO MAFAVUKE, RIGHT TO
12.28	FROM STANGER TAXI RANK TURN LEFT TO BALCOMB PROCEED AND TURN RIGHT TO JOIN R102 ALONG R10 CROSSOVER N2 FREEWAY INTO SHEFIELD BEACH RC OFF PASSENGERS PASSING CBD TO BP GARAGE TO PASSENGERS AND RETURN TO STANGER TAXI RANK	02 TURN LEFT SALT ROCK ROAD AND DAD PROCEED SHEFIELD BEACH ROAD DROP SHEFIELD BEACH DROP OFF AND PICK UP
12.29	FROM STANGER TAXI RANK TURN INTO BALCOMB ST PASSING STANGER POLICE STATION TURN INTO R10 SCHOOL TURN LEFT PROCEED TO SHOMBELA TOWN RETURN TO STANGER TAXI RANK ON THE SAME ROU	2 TURN RIGHT TO ZIHLABATHINI PASSING LLOYD SHIP DROP OFF AND PICK UP PASSENGER AND
12.30	FROM STANGER TAXI RANK TURN LEFT INTO BALCOM ROAD TURN LEFT INTO R102 PROCEED TURN LEFT BI HLOMENDLINI TOWNSHIP DROP OF AND PICK UP PAS ON THE SAME ROUTE.	DWOOD ROAD PASS BP GARAGE PROCEED
12.31	FROM STANGER TAXI RANK TURN INTO BALCOMB ST PROCEED PASSING STANGER POLICE STATION TURN TOWNSHIP DROP OFF AND PICK UP PASSENGER AND ROUTE.	RIGHT R102 PROCEED TUR4 RIGHT TETE
12.32	FROM STANGER TAXI RANK TURN LEFT TO BALCOMB BEFORE PASSING GROUTVILLE HIGH SCHOOL THEN I DROP OFF AND PICK UP PASSENGERS and RETURN T	NTO D226 AT THEMBENI ONE (MJOSTY STOP) TO



Department: Transport **Province of KwaZulu-Natal** 



OCT REGION: ALL

	transport Department: Transport Province of KwaZulu-Natal		GAZETTE LGKZNG44-2016- OCT REGION: ALL
1)	Application Number: APP0081668	2)	Gazette Number: LGKZNG44-2016-OCT
3)	Applicant: N A MNGOMA ID NO. 5201016984089 Association: DUNDEE TRANSPORT ASSOCIATION	4)	Applicant Address: P O BOX 1264 DUNDEE KWAZULU-NATAL
	Existing Licence Holder: NOT APPLICABLE ID NO. NOT APPLICABLE	6)	3000 <b>Existing Licence Holder Address:</b> NOT APPLICABLE
7)	Type of application: NEW OPERATING LICENCE	8)	Operating Licence Number: LKNKZN0143381
9)	Vehicle Type: MINIBUS	10)	1 X 15 (SEATED) + 0 (STANDING)
11)	Region: UMZINYATHI		
12.1	9.4 ROUTE - PEACEVALE/ FORESTDALE		
12.2	From Dundee Taxi Rank turn right into Smith Street, proceed along Smith Street, turn right into Victoria Street (R68), turn right into Hajee Jamal Street, proceed along Hajee Jamal Street, and turn right into Peacevale, offload load. Proceed with Hajee Jamal Street into Forestdale, offload, load. From Forestdale turn right into Commercial Street, proceed along Commercial Street straight into Wilson Street, proceed along Wilson Street, turn right into Victoria Street (R68), Proceed along Victoria Street (R68), and turn left into Taxi Rank.		
12.2	DUNDEE TRANSPORT ASSOCIATION		
	Route 1. FROM DUNDEE TO NEWCASTLE (via HATT KILBARCHAN)	INGSP	RUIT, BALLENGEICH, DANNHAUSER,
	From Dundee Taxi Rank turn right into Smith Street, proceed along Smith Street, turn right into Victoria Street (R68), proceed along Victoria Street (R68), turn right into Karl Landman Street, proceed along Karl Landman, follow R68 turn right into R621 proceed along R621 to Hattingspruit, follow R621 to Dannhauser, follow R621 to N11, turn right into N11, follow N11 to Newcastle off ramp, left to Newcastle (Allen Street), proceed along Allen Street turn left into Terminus Street, proceed along Terminus Street, turn right into Newcastle Taxi Rank, offload, load and return along the forward route in reverse.		
12.3	Route 3. DUNDEE-POMEROY (VIA HELPMEKAAR)		
	From Dundee Taxi Rank turn right into Smith Street, pr (R68), proceed along Victoria Street, left into Wilson St Helpmekaar, follow R33 to Pomeroy, turn into Shepston Pomeroy Taxi Rank and return along the forward route	reet (R3 ne Stree	33), proceed along Wilson Street, follow R33 to et, proceed along Shepstone Street, turn left into
12.4	9.5 ROUTE – PEACEVALE/FORESTDALE		
	From Dundee Taxi Rank turn right into Smith Street, pr (R68), turn left into Browning Street, and proceed along From Mpati Road turn right into Union Street, proceed a Pick 'n Pay Centre, offload, load. Proceed along Karl La offload, load	g Brown along U	ing Street straight into Mpati Road, offload, load. nion Street, turn left into Karl Landman Street to

X		<b>transport</b> Department: Transport Province of KwaZulu-Natal		GAZETTE LGKZNG44-2016- OCT REGION: ALL
12.5	From Dun (R68), pro Street, tur N11 to Lao Willis Stre turn right i	ceed along Victoria Street (R6 n left into R614, proceed along dysmith, proceed along N11 s et, proceed Willis Street, turn nto Alfred Street, turn left into ceed along Lyell Road, and tu	Smith Street, proceed along Smith Street, tu 8), turn right into Karl Landman Street, proc g R614, turn left into R602, proceed along R traight to Newcastle Road, proceed along N right into Illing Street Taxi Rank, offload only Crowshaw Road, proceed along Crowshaw rn left into Ladysmith Taxi Rank, offload, loa	ceed along Karl Landman 1602, turn left into N11, follow ewcastle Road, turn left into y. Proceed along Illing Street, Road, straight into Lyell
12.6	From Dun (R68), pro Street, tur	ceed along Victoria Street (R6 n left into R614, proceed along	IP, GLENCOE Smith Street, proceed along Smith Street, tu 8), turn right into Karl Landman Street, proc 9 R614 into Glencoe, turn left into Biggar Str and return along the forward route in reverse	ceed along Karl Landman reet or Uithoek Street, across
12.7	From Dun (R68), pro Nquthu (R	ceed along Victoria Street (R6	Smith Street, proceed along Smith Street, tu 8), follow R68/R33, turn right into R68 follov along P50/3 to Nkandla Taxi Rank, offload,	w R68 to Nquthu, turn right at
12.8	From Dun (R68), pro Nquthu (R along the CONDITIC 1. The pic agreemen 2. The rou	iceed along Victoria Street (R6 168/P54), across P54 into P36, forward route in reverse. DNS / RESTRICTIONS king up and setting down of pa t between Dundee Taxi Assoc	Smith Street, proceed along Smith Street, tu 88), follow R68/R33, turn right into R68 follow /2, proceed along P36/2 turn left into Nqutu assengers on this route must be conducted a iation and Nquthu Taxi Association dated 2 ose members and vehicle for which specific	w R68 to Nquthu, turn right at Taxi Rank, offload, load and strictly and in accordance with 006. 01. 03.

12.9



Route 16

#### transport

Department: Transport **Province of KwaZulu-Natal** 



**REGION: ALL** 

DUNDEE – ANNIEVILLE 16.1 ALTERANTIVE 1 From Dundee Taxi Rank turn right into Smith Street, proceed along Smith Street, turn right into Victoria Street (R68), proceed along Victoria Street (R68), turn right into Karl Landman Street, proceed along Karl Landman Street, follow R68 turn right into R621 proceed along R621 to Hattingspruit, follow R621 to Dannhauser, follow R621, turn right into P38, proceed along P38 to Annieville, KwaMdakane Taxi Rank, offload, load and return along the forward route in reverse. CONDITIONS: NO PICK UP ALLOWED AT ANNIVILLE AS PER THE INSTRUCTION OF DUNDEE TAXI ASSOCIATION.

#### 16.2 ALTERNATIVE 2

From Dundee Taxi Rank turn right into Smith Street, proceed along Smith Street, turn right into Victoria Street (R68), proceed along Victoria Street (R68), turn left into Browning Street, proceed along Browning Street, turn right into Union Street, proceed along Union Street, turn left into ArgyII Street, proceed along ArgYLL Street to P272 follow P272 to Annieville,KwaMdakane Taxi rank,offload,load and return along forward route in reverse.



Department: Transport **Province of KwaZulu-Natal** 



**REGION: ALL** 

12.10 Route 14 14. DUNDEE - GERMISTON 14.1 ALTERNATIVE 1 From Dundee Taxi Rank turn right into Smith Street, proceed along Smith Street, turn right into Victoria Street (R68), proceed along Victoria Street (R68), turn right into Karl Landman Street, proceed along Karl Landman Street (R68), follow R68, turn right into R621, follow to N11 to Hattingspruit, ,follow R621 to Dannhauser, follow R621 to N11, turn right into N11, follow N11 to Newcastle, proceed though Newcastle turn left into R34 toward (Memel), proceed along R34 to Memel, follow R34 to Vrede, follow R34 to Cornelia (R103), follow R103, follow R103 to Villiers, proceed along R103 and turn right into N3, follow N3 to Heidelberg, proceed and along N3 to Vosloorus, proceed with N3 offramp into Barry Marais Road (R21/Met43), proceed to Boksburg/Vosloorus Taxi Rank proceed along Barry Marais Road (R21/Met 43) on ramp, into N3, proceed with N3, to N17 offramp into Olivier Road (M53), proceed with M53 to Germiston Railway Station Taxi Rank, offload, load and return along the forward route in reverse. ALTERNATIVE 2 14.2 From Dundee Taxi Rank proceed as per route 14.1 above up to Newcastle. Bypass Newcastle and proceed along N11 to Volksrus into Laingsnek Street, proceed along Laingsnek Street, turn left into Joubert Street, proceed along Joubert Street, turn right into Dan Pienaar Street (R543), proceed along Dan Pienaar Street, turn right into R23, follow R23 to Standerton (Botha Street), proceed along Botha Street, turn left into Lombaard Street,

proceed along Lombaard Street, turn left into Krog Street, proceed along Krog Street, exit Standerton on R23, follow R23 past Greylingstad, follow R23 past Balfour, follow R23 to Heidelberg, at Heidelberg turn right into N3 towards Johannesburg, follow N3 to Vosloorus, proceed with N3 offramp into Barry Marais Road (R21/Met43), proceed to Boksburg/Voksloorus Taxi Rank, proceed along Barry Marais Road (R21/Met 43), onramp into N3, proceed with N3 to N17 interchange, proceed with N3 right to Germiston (N17 East), proceed with N17 offramp into Olivier Road (M53), proceed with M53 to Germiston Railway Station Taxi Rank, offload, load and return along the forward route in reverse.

#### 12.11 Route 4

4. DUNDEE-DANNHAUSER

From Dundee Taxi Rank turn right into Smith Street, proceed along Smith Street, turn right into Victoria Street (R68), proceed along Victoria Street (R68), turn into Karl Landman, proceed along Karl Landman Street, follow R68 turn right into R621, proceed along R621 to Hattingspruit, follow R621 to Dannhauser, across the bridge into Dannhauser, turn left into Main Street (R204) and proceed to Dannhauser Taxi Rank, off load and return along the forward route in reverse.

×	transport         Department:         Transport         Province of KwaZulu-Natal	GAZETTE LGKZNG44-2016- OCT REGION: ALL
12.12	CONDITIONS/RESTRICTIONS	
	1. Passengers may be picked up and / or set down only designated Taxi Ranks Bus Stops.	or Taxi Stops, which shall exclude
	<ol> <li>On the inbound trip to Durban, Pietermaritzburg, Empangeni, Germiston, Vryl Johannesburg no passengers may be picked up enroute from leaving the magis destination rank.</li> </ol>	
	3. On the return trip to Dundee, no passengers may be set down until reaching t	the Magisterial District of Dundee.
	4. Entry or ranking on private property is not permitted without the written permis which must be supplied to the Board before uplifting the operating licence	ssion of the landlord, a copy of
	5. Without having entered into an agreement with the other operators on a comr Section 88 (2) (b) of Act 22 of 2000, picking up or setting down of passengers o copy of such agreement must be supplied to the Board.	
	6. At ranks, whether on-street or off-street, only the taxis that can be accommod occupy the rank, excess vehicles must hold elsewhere at designated holding and	
	7. Rank permits or letters of authority must be produced when uplifting, in respeared arrears, in particular major towns and cities and in particular in respect of inter-particular inter-particular in respect of inter-particular inter-par	
	8. The vehicle must be covered by motor vehicle insurance as well as personal	liability insurance.
	9. The allocation of any route or portion of he route is subject to the condition the allocated in good faith and such route will be invalid should it transpire that the r caused conflict due to it having been approved based on incorrect or false inforr a result of an error. In such instance the operating licence must be returned to the caused conflict due to the such instance the operating licence must be returned to the caused operation.	oute or portion thereof will, or has mation supplied to the Board, or as
12.13	15. DUNDEE – JOHANNESBURG	
	ALTERNATIVE ROUTE 1	
	From Dundee Taxi Rank turn proceed as per route 14.1 above up to N3 at Heid Johannesburg, turn right into M2, proceed with M2 offramp into Siemert Road ( into End Street, proceed with End Street offramp into Anderson Street, proceed into Nugget Street, turn left into Commissioner Street (R24), turn right into Rissi Villiers Street, turn left into Wanderers Street, turn left into Noord Street (Johanr offload, load and return along the forward route in reverse.	M31), proceed with Siemert Road, with Anderson Street, turn right k Street (M9), turn right into De
	ALTERNATIVE ROUTE 2 From Dundee Taxi Rank proceed as per route 14.2 above up to N3 at Heidelber towards Johannesburg, follow N3 to Johannesburg, turn right into M2, proceed Road (M31), proceed with Siemert Road, into End Street, into Anderson Street, right into Commissioner Street (R24), turn right into Rissik Street (M9), turn right Wanderers Street, turn left into Noord Street (Johannesburg Railway Station Ta along forward route reverse.	I with M2 offramp into Siemert turn right into Nugget Street, turn t into De Villiers Street, turn left

X		<b>transport</b> Department: Transport <b>Province of KwaZulu-Natal</b>	GAZETTE LGKZNG44-2016- OCT REGION: ALL
12.14	Route 5. [	DUNDEE –PIETERMARITZBURG	
	5.1 ALTE	RNATIVE ROUTE 1	
	(R68), pro left into R6 follow R60 turn right i Frere, turr Street, tur	dee Taxi Rank turn right into Smith Street, proceed alo oceed along Victoria Street (R68), turn right into Karl La 614, proceed along R614, turn left into R602, follow R6 02 to Elandslaagte, proceed along R602, turn left into N into P325, proceed to P544, proceed to Colenso, bypas n left into N3, proceed with N3 to Pietermaritzburg, turn n left into Masukwana (East Street), turn right into Jabu n left into Piet-Maritz Street, turn left into Pine Street to I).	Indman Street, proceed along Karl Landman, turn 502 to Wasbank, follow R602 to Wessesnek, 111, follow N11 to Ladysmith, turn left into P32, ssing Colenso, turn left into R103, proceed to right at Bhambatha (Greytown Road) into Church J Ndlovu (Loop Street), turn right into Boshoff
	OR		
	Street), rig Street, to Street, rig	Greytown Road left into Bhambatha (Greytown Road) ir ght into Jabu Ndlovu (Loop) Street, right into Boshoff St Church Street Terminal No1 (Church / Pine) (KPC0031 ht into Berg Street, right into East Street, left into Churc llong the remainder of the forward route in reverse.	treet, left into Piet- Maritz Street, left into Pine I), and return into Church Street, left into West
12.15			
	18.1 ALTE From Dun (R68), pro along R68 Nkwaleni,	DUNDEE – EMPANGENI ENATIVE 1 Idee Taxi Rank turn right into Smith Street, proceed alo Idee Taxi Rank turn right into Smith Street, proceed alo Idee Taxi Rank turn right into R Idee Taxi Rank (R68), follow R68/R33, turn B to Babanango, follow R68 up to R34, turn right into R turn left towards Empangeni (R34), proceed along R34 Weightman Street Taxi Rank "A", offload, load and retu	right into R68, follow R68 to Nquthu, proceed 34, follow R34 to Melmoth, follow R34 to 4 to Empangeni, straight into Main Road, turn
	From Dun (R68), pro proceed a Taxi Rank proceed a	ERANTIVE 2 idee Taxi Rank turn right into Smith Street, proceed alo cceed along Victoria Street (R68), follow R68/R33 to Vr long R34 towards Ulundi (R34), into R66, and proceed return to R34, follow R34 to Melmoth, follow R34 to Ni long R34 to Empangeni straight into Main Road, turn ri return along the forward route in reverse.	yheid, turn right into Vryheid Bypass (R34) d to Ulundi Taxi Rank, offload only. From Ulundi kwaleni, turn left towards Empangeni (R34),



Department: Transport Province of KwaZulu-Natal

GAZETTE LGKZNG44-2016-OCT

#### **REGION: ALL**

12.16 6. DUNDEE-DURBAN

	6.1 ALTERNATIVE ROUTE 1
	From Dundee Taxi Rank follow route 5.1 above up to the N3, proceed with N3 to Cato Ridge, along N3 off ramp into M13, proceed with Old Main Road (M31), turn right into Moodle Street Pinetown, and offload only. Proceed with Moodle Street, turn right into Old Main Road M31, proceed with Old Main Road, turn right into Stappleton Road (M5) proceed with Stappleton Road (M5), turn left into J. S. Marwick Highway (M13), proceed with J. S. Marwick Highway (M13) onramp, into N3, proceed with N3 offramp into Old Dutch Road (M13), proceed with Old Dutch Road straight into Alice Street, offload only at YMCA. Proceed with Alice Street (M4) turn left into Albert Street, then Umgeni Road, turn left into Crabble Street, turn left into Osborne Street, offload and load and return as per return route no 6.3 below and the remainder of the forward route in reverse.
	6.2. ALTERNATIVE ROUTE 2
	From Dundee Taxi Rank follow the same route as in 3 above up to Pomeroy, proceed to Tugela Ferry, proceed to Keate's Drift, proceed to Greytown, proceed to New Hanover, and proceed to Pietermaritzburg, entering along New Greytown Road, proceed with New Greytown Road to onramp to N3, proceed with N3, bypass Cato Ridge, proceed along N3- off ramp into M13, left into Old Main Road (M31), proceed with Old Main Road (M31), turn right into Moddle Street Pinetown, offload only. Proceed with Moodle Street, turn right into Old Maid Road (M31), proceed with Old Main Road M31, turn right into Stappleton Road (M5) proceed with Stappleton Road (M5), turn left into J. S. Marwick Highway (M13), proceed with J. S. Marwick Highway (M13), proceed with N3 offramp into Old Dutch Road (M13), proceed with Old Dutch Road straight into Alice Street, offload only at YMCA. Proceed with Alice Street (M4) turn left into Albert Street, then into Umgeni Road, turn left into Crabble Street, turn left into Osborne Street to Osborne Taxi Rank, offload and load and return as per return route no 6.3 below and the remainder of the forward route in reverse.
	CONDITIONS/RESTRICTIONS No picking up of passengers is allowed on the forward journey, no setting down of passengers is permitted on the return journey between Dundee and Durban.
	6.3 RETURN ROUTE
	FROM DURBAN TO DUNDEE
	From Osbourne Street Taxi Rank into First Avenue join Epson Road, Umgeni Road into Leopold Street, Canongate Road, into the Western Freeway (N3) and proceed along N3 and the remainder of the forward route in reverse to Dundee.
12.17	9. DUNDEE-LOCAL
	9.1 ROUTE 1-SIBONGILE TOWNSHIP
	From Dundee Taxi Rank turn right into Smith Street, proceed along Smith Street, proceed along Smith Street, turn right into Victoria Street (R68), turn left into Conrhill Street, and proceed along Cornhill Street straight into Sibongile, offload, load and return along the forward route in reverse.

×	transport         Department:         Transport         Province of KwaZulu-Natal	GAZETTE LGKZNG44-2016- OCT REGION: ALL
12.18	2. DUNDEE TO RORKE'S DRIFT (VIA BON DOU/DE WAAL)	
	From Dundee Taxi Rank turn right into Smith Street, proceed along Smith Street, turr (R68), proceed along Victoria Street (R68), turn left into Wilson Street (R33), proceed R33, turn left into P190 (via Bon Dou) proceed along P190 to Rorke's Drift, Shiyane N return along the forward route in reversal.	l along Wilson Street, follow
	3. DUNDEE-POMEROY (VIA HELPMEKAAR)	
	From Dundee Taxi Rank turn right into Smith Street, proceed along Smith Street, turr (R68), proceed along Victoria Street, left into Wilson Street (R33), proceed along Wils Helpmekaar, follow R33 to Pomeroy, turn into Shepstone Street, proceed along Shep Pomeroy Taxi Rank and return along the forward route in reverse.	son Street, follow R33 to
12.19	7. DUNDEE-WASBANK	
	From Dundee Taxi Rank right into Smith Street, proceed along Smith Street, turn righ proceed along Victoria Street (R68), follow P33-2, proceed along P33-2 to Wasbank, left into Station Street, Wasbank Taxi Rank, offload, load, return along the forward ro	proceed along P33-2, turn
12.20	8. DUNDEE-VRYHEID	
	From Dundee Taxi Rank turn right into Smith Street, proceed along Smith Street, turr (R68), proceed with R68/33 becoming R33, proceed with R33(P34-3) to Vryheid Tow turn right into Vryheid Taxi Rank, offload only. From Vryheid Taxi Rank turn left into C Church Street straight into Stretch Crescent, turn left into Railway Station Taxi Rank, Railway Station Taxi Rank turn right into Strech Crescent, proceed into Church Stree Rank, load only and return along Church Street, into R33 and proceed along the rema- reverse	n straight into Church Street, Church Street, proceed along and offload only. From t, turn right into Vryheid Taxi
12.21	9.2 ROUTE 2-DUNDEE HOSPITAL	
	From Dundee Taxi Rank turn right into Smith Street, proceed along Smith Street, pro right into Victoria Street (R68), turn left into Corporation Street, proceed straight into I load and return along forward route in reverse.	5
12.22	9.3 ROUTE 3 – STRATHMORE PARK	
	From Dundee Taxi Rank turn right into Smith Street, proceed along Smith Street, turn (R68), and turn right into Strathmore, offload, load and return along forward route in r	

		Department: Transport Province of KwaZulu-Natal		GAZETTE LGKZNG44-2016- OCT REGION: ALL
1)	Applicatio	on Number: APP0081672	2)	Gazette Number: LGKZNG44-2016-OCT
3)	ID NO. 80	: VJ DLADLA 01045521085 on: STANGER TAXI OWNERS ASSOCIATION	4)	Applicant Address: P O BOX 4555 KWADABEKA 4450
5)		Licence Holder: NOT APPLICABLE OT APPLICABLE	6)	Existing Licence Holder Address: NOT APPLICABLE
7)	Type of a	oplication: NEW OPERATING LICENCE	8)	Operating Licence Number: NOTAVAILABLE
9)	Vehicle T	ype: MINIBUS	10)	1 X 14 (SEATED) + 0 (STANDING)
11)	Region: Il	.EMBE		
12.1	Balcon and dro		t into F idge to	
12.2	Balcom Zinkwa set of r	zi, Fort Pearson Tugela, turn left to join D 258 pro	t to joir	ner of Cato and Balcomb Street, turn left into n R102 proceed passing Newgeudeland, Darnal, and turn right into P459 proceed and turn left at the p off passengers and pick up passengers to Stanger
12.3	Route 3.Stanger to PietermaritzburgFrom Stanger taxi rank right at the corner of Cato and Balcomb Street, turn right into Balcomb Street, turn left into Cato Street, turn right into Mahtma Ghandi Street which becomes Albert Luthuli Street, join R74, pass Maphumulo, pass Kranskop and proceed with R74 proceed and turn left into R33 proceed passing Seven Oak, pass New Hanover proceed with R33 and turn left to Bhambatha Road which becomes Dr Chota Motala Road becoming Church Street turn left to Pietermaritzburg taxi rank (drop off and pick up passengers to Stanger taxi rank using the same route.)			
12.4	Balcon into R6 pass H Ophon	Route 4.Stanger to ManguziFrom Stanger taxi rank at the corner of Cato Street and Balcomb Street, turn left into Balcomb Street, turn right into Gledowmill Road, turn left into R102 passing Mandini ,Gingindlovu and turn left into R66, turn right into R102 to Mthunzini, pass Mtunzini , pass Empangeni using R102 join N2 to Mtubatuba pass Hluhluwe, pass Mkhuze, turn right into P522/1 pass Jozini proceed and turn right into P55/2 proceed to Ophondweni and drop off passengers proceed and join R22, proceed until Manguzi then turn right into Manguzi taxi rank (Drop off and pick up passengers and back to Stanger taxi rank )		
12.5	Balcom picking into Sa Dolphin Boulev Compe traffic c using E police	It Rock Road cross N2 Freeway proceed pass Size or Crescent Road ,join Ocean Drive, join Dolphin C ard Road proceed and turn into taxi stop next to S ensation Beach Road , turn left to join Hawkins Ro sircle and turn left into Ballito business park ( drop	ght into raal ra zani so Cresce Spar (c bad, lef off an join S huli St	o R102 pass Ntshawini, Mellville, Groutville start ailway station (pick and drop) proceed and turn left chool, pass Shell garage, pass Salt Rock Hotel ,join ent proceed and turn right into Compensation Beach drop off and pick up passengers), Return using ft into Ballito Drive pass Caltex garage proceed to a nd pick up passengers) Return to Stanger taxi rank Salt Rock Road, turn right to join R102 pass Umhlali
12.6	RIGHT PASSE LEFT	INTO KING SHAKA STREET TURN LEFT INTO ENGERS PASS KWANYONGO SPAZA SHOP AT	R74 F MAD RE TO	DUNDUBE AND DROP OF PASSENGERS TURN DEMKHAMBINI STOP AT MADUNDUBE, DROP



12.7

# transport

Department: Transport **Province of KwaZulu-Natal** 



OCT

#### Province of KwaZulu-Natal REGION: ALL Route 5.Stanger to Ballito BayFrom Stanger taxi rank at the corner of Cato and Balcomb Street, turn left into Balcomb Street, turn right into Gledowmill Road, turn right into R102 pass Ntshawini, Mellville, Groutville start picking up and dropping off at Etete proceed to Shakaskraal railway station ( pick and drop) proceed and turn into Salt Pock Pood cross N2 Ereaway proceed notes Sizari school, pass Shell gazage, pass Salt Pock Hotel

	Balcomb Street, turn right into Gledowmill Road, turn right into R102 pass Ntshawini, Mellville, Groutville start picking up and dropping off at Etete proceed to Shakaskraal railway station (pick and drop) proceed and turn left into Salt Rock Road cross N2 Freeway proceed pass Sizani school, pass Shell garage, pass Salt Rock Hotel ,join Dolphin Crescent Road ,join Ocean Drive, join Dolphin Crescent proceed and turn right into Compensation Beach Boulevard Road proceed and turn into taxi stop next to Spar (drop off and pick up passengers), Return using Compensation Beach Road , turn left to join Hawkins Road, left into Ballito Drive pass Caltex garage proceed to a traffic circle and turn left into Ballito business park (drop off and pick up passengers) Return to Stanger taxi rank using Ballito Drive turn left to join N2 proceed turn left to join Salt Rock Road, turn right to join R102 pass Umhlali police station, pass Stanger police station join Albert Luthuli Street , turn right into Balcomb Street and turn left into Stanger taxi rank (drop off and pick up passengers).
12.8	FROM STANGER TAXI RANK TURN LEFT INTO BALCOMB STREET, RIGHT INTO GLEDOW MILL ROAD TURN LEFT INTO R102 TURN RIGHT INTO R74 PROCEED TO BLYTHEDALE BEACH TO DROP OFF AND PICK UP PASSENGERS AND RETURN TO STANGER TAXI RANK ON THE SAMEROUTE.
12.9	FROM STANGER TAXI RANK TURN RIGHT INTO GLEDOW MILL ROAD, TURN RIGHT INTO R102 PROCEED ALONG R102 TURN LEFT AND PASS GROUTVILLE CLINIC PASS ALDENVILLE PRIMARY SCHOOL PASS THE CHARLOTEDALE RAILWAY STATION AT TURN LEFT TO CHARLOTEDALE INFORMAL SETTELMENT, PICK UP AND DROP PASSENGERS AND RETURN TO STANGER TAXI RANK ON THE SAME ROUTE.
12.10	FROM STANGER TAXI RANK RIGHT TO BALCOMB STREET LEFT TO CHIEF ALBERT STREET PROCEED PASSING STANGER POLICE STATION TURN RIGHT TO R102 PASSING CRANBROOK ROAD PROCEED ALONG CRANBOOK ROAD AND PASS ZILUNGISELE PRIOMARY SCHOOL AND MGIGIMBE PRIMARY SCHOOL BOTH ON THE LEFT AND AT CRANBROOK PICK AND DROP PASSENGERS AND RETURN TO STANGER TAXI RANK ON THE SAME ROUTE.
12.11	FROM STANGER TAXI RANK RIGHT INTO BALCOMB STREET LEFT INTO GLEDOMILL ROAD TURN RIGHT INTO KING SHAKA ROAD PROCEED ALONG DOESBURGH ROAD TURN LEFT TO P10 PASS SHAKAMBULA PASS EMPUMELELO CLINIC LEFT INTO DORINGKOP DROP AND PICK UP PASSENGERS AND RETURN ON TO STANGER TAXI RANK ON THE SAME ROUTE.
12.12	FROM STANGER TAXI RANK RIGHT BALCOMBE STREET TURN LEFT TO CHIEF ALBERT LUTHULI STREET PROCEED PASSING STANGER POLICE STATION TURN RIGHT TO R102 PROCEED ALONG R102TURN RIGHT ON COMPENSATION ROAD PROCEED TO DRIEFONTEIN TAXI RANK DROP AND PICK UP PASSENGERS AND RETURN TO STANGER TAXI RANK ON THE SAME ROUTE.
12.13	FROM STANGER TAXI RANK TURN LEFT TO BALCOMB STREET TURN RIGHT TO GLEDOW MILL TURN LEFT TO R102 NORTH, PROCEED STRAIGHT UNTIL TURN LEFT TO R34 TURN RIGHT TO UNNAMED ROAD AFTER MAXWELL TURN RIGHT TO COMMERCIAL ROAD AND TURN RIGHT INTO EMPANGENI B RANK. DROP OF AND PICK UP PASSENGERS AND RETURN TO STANGER TAXI RANK ON THE SAME ROUTE
12.14	FROM STANGER TAXI RANK TURN LEFT TO BALCOMB TURN RIGHT TO GLEDOW MILL ROAD, LEFT TO R102 TURN RIGHT TO JOIN R74 PROCEED STRAIGHT UNTIL YOU JOIN N2 SOUTH FREEWAY PROCEED AND TURN TO THE FIRST LEFT TURN OFF TURN RIGHT TO D226 AND CROSS OVER N2 FREEWAY, TURN TO THE FIRST RIGHT PALM LAND PASSING B&B TO ETHEMBENI TWO DROP OFF AND PICK UP PASSENGERS AND RETURN TO STANGER TAXI RANK ON THE SAME ROUTE
12.15	FROM STANGER TAXI RANK TURN LEFT TO BALCOMB STREET TURN RIGHT INTO GLEDOW MILL ROAD CROSS R102 THEN PROCEED ALONG GLEDOW MILL ROAD PASSING GLEDOW SUGAR MILL DROP OFF PASSENGERS TO GLEDOW MINI MARKET AND DROP OFF AND PICK UP PASSENGERS PROCEED TO GLEDOW MILL MINI MARKET AND DROP OFF AND PICK UP PASSENGERS AND RETURN TO STANGER TAXI RANK IN THE SAME ROUTE.
12.16	FROM STANGER TAXI RANK TURN LEFT INTO BELCOMB STREET TURN LEFT INTO GLEDOW MILL ROUTE, RIGHT INTO KING SHAKA STREET LEFT INTO R74, PROCEED AND TURN LEFT INTO DURBAN STREET INTO GREYTOWN TAXI RANK DROP OFF AND PICK UP PASSENGERS RETURN TO STANGER TAXI RANK ON THE SAME ROUTE.
12.17	FROM STANGER TAXI RANK TURN INTO BALCOMB STREET TURN LEFT INTO CHIEF ALBERT STREET PASSING STANGER POLICE STATIONTURN RIGHT TO JOIN R102 PASSING NONHLEVU HIGH SCHOOL AT GROUTVILLE DROP OFF AND PICK UP PASSENGER AND TURN RIGHT TO D393 AT GROUTVILLE DROP OFF AND PICK UP PASSENGERS AND RETURN TO STANGER TAXI RANK ON THE SAME ROUTE
12.18	FROM STANGER TAXI RANK TURN RIGHT TO BALCOMB STREET AND LEFT TO ALBERT LUTHULI STREET JOIN R102 PROCEED AND TURN RIGHT TO NOKUKHANYA LUTHULI STREET PASS LUTHULI MUSEUM TURN LEFT AT THE T JUNCTION PASS THE GRAVE YARD AT MELANDA TO DROP OF AND PICK UP PASSENGERS AND RETURN TO STANGER TAXI RANK ON THE SAME ROUTE.

	transport         Department:         Transport         Province of KwaZulu-Natal	GAZETTE LGKZNG44-2016- OCT REGION: ALL
12.19	FROM STANGER TAXI RANK RIGHT INTO BALCOMB STREET LE INTO KING SHAKA PROCEED INTO DOESBURG ROAD, LEFT INT PICK UP PASSENGERS AND RETURN TO STANGER TAXI RANK	TO LINDELANI ROAD DROP OFF AND
12.20	FROM STANGER TAXI RANK LEFT ONTO BALCOMB STREET TU LEFT INTO R102 RIGHT INTO R74 PROCEED TO JOIN N2 NORTH PLAZA, PROCEED UNTIL TURN RIGHT TO JOIN TO JOIN R618 T RIGHT INTO MTUBATUBA TAXI RANK, DROP OFF AND PICK UP THE SAME ROUTE.	H FREEWAY PASS MTHUNZINI TOLL URN LEFT TO INYATHI ROAD AND TURN
12.21	FROM STANGER TAXI RANK LEFT BALCOMB STREET, TURN RI RIGHT TO R102 TURN RIGHT INTO NEW GEELERLAND AND DRI RETURN TO STANGER TYAXI RANK ON THE SAME ROUTE.	GHT TO GLEDOW MILL ROAD TURN OP OFF AND PICK UP PASSENGERS AND
12.22	FROM STANGER TAXI RANK TURN INTO BALCOMB STREET TU PASSING STANGER POLICE STATION TURN INTO R102 TURN R TO NKOBONGO TOWNSHIP DROP OFF AND PICK UP PASSENG RANK ON THE SAME ROUTE.	RIGHT INTO CEMETERY ROAD PROCEED
12.23	FROM STANGER TAXI RANK TURN RIGHT TO BALCOMB STREE STREET PROCEED STANGER PASSING POLICE STATION JOIN CROSSING AND TURN RIGHT INTO NTSHAWINI AREA THEN LEI AND PICK PASSENGERS AND RETURN TO STANGER TAXI RAN	R102 TURN RIGHT AT GLEDOW FT AT MAGANGA COTTAGE TO DROP
12.24	FROM STANGER TAXI RANK TURN INTO BALCOMB STREET TU LEFT INTO R102 TURN LEFT TO DARNALL ROAD TURN LEFT AN NYATHIKAZI DROP OFF AND PICK UP PASSENGER AND RETUR SAME ROUTE	ND PROCEED NYATHIKAZI PROCEED TO
12.25	FROM STANGER TAXI RANK LEFT TO BALCOMB STREET TURN RIGHT TO KING SHAKA ROAD PROCEED ALONG DOESBURG R AND DROP OFF PASSENGERS AND RETURN TO STANGER TAX	OAD TURN LEFT TO SANSOSI PICK UP
12.26	FROM STANGER TAXI RANK TURN INTO BALCOMB STREET TU PASSING STANGER POLICE STATION TURN INTO R102 INTO SI SCHOOL ROAD PROCEED TO NKOBONGO TOWNSHIP DROP O RETURN TO STANGER TAXI RANK ON THE SAME ROUTE	HAKASKRAAL CBD TURN RIGHT INTO
12.27	FROM STANGER TAXI RANK TURN LEFT TO BALCOMB STREET TURN RIGHT INTO KING SHAKA, TURN LEFT INTO MAHATMA G, STREET ALONG SHAKAVILLE, DROP OFF PASSENGER AND PIC INTO SHAKAVILLE STREET LEFT TO SCHOOL STREET LEFT TO NOBAMBA RIGHT TO MFECANE AND DROP OFF AND PICK UP F STANGER TAXI RANK ON THE SAME ROUTE.	ANDI ROAD TURN RIGHT INTO CATO CK UP TURN LEFT TO BAUHINIA RIGHT MDIMA RIGHT TO MAFAVUKE, RIGHT TO
12.28	FROM STANGER TAXI RANK TURN LEFT TO BALCOMB STREET PROCEED AND TURN RIGHT TO JOIN R102 ALONG R102 TURN CROSSOVER N2 FREEWAY INTO SHEFIELD BEACH ROAD PRO OFF PASSENGERS PASSING CBD TO BP GARAGE TO SHEFIELI PASSENGERS AND RETURN TO STANGER TAXI RANK ON THE	LEFT SALT ROCK ROAD AND CEED SHEFIELD BEACH ROAD DROP D BEACH DROP OFF AND PICK UP
12.29	FROM STANGER TAXI RANK TURN INTO BALCOMB STREET TU PASSING STANGER POLICE STATION TURN INTO R102 TURN F SCHOOL TURN LEFT PROCEED TO SHOMBELA TOWNSHIP DRO RETURN TO STANGER TAXI RANK ON THE SAME ROUTE	RIGHT TO ZIHLABATHINI PASSING LLOYD
12.30	FROM STANGER TAXI RANK TURN LEFT INTO BALCOMB STREE ROAD TURN LEFT INTO R102 PROCEED TURN LEFT BDWOOD I HLOMENDLINI TOWNSHIP DROP OF AND PICK UP PASSENGER ON THE SAME ROUTE.	ROAD PASS BP GARAGE PROCEED
12.31	FROM STANGER TAXI RANK TURN INTO BALCOMB STREET TU PROCEED PASSING STANGER POLICE STATION TURN RIGHT F TOWNSHIP DROP OFF AND PICK UP PASSENGER AND RETURN ROUTE.	R102 PROCEED TUR4 RIGHT TETE
12.32	FROM STANGER TAXI RANK TURN LEFT TO BALCOMB STREET BEFORE PASSING GROUTVILLE HIGH SCHOOL THEN INTO D22 DROP OFF AND PICK UP PASSENGERS and RETURN TO STAND	6 AT THEMBENI ONE (MJOSTY STOP) TO



Department: Transport **Province of KwaZulu-Natal** 



OCT REGION: ALL

		transport Department: Transport Province of KwaZulu-Natal		GAZETTE LGKZNG44-2016- OCT REGION: ALL
1)	Application	Number: APP0081676	2)	Gazette Number: LGKZNG44-2016-OCT
3)	Applicant: \ ID NO. 8001 Association		4)	Applicant Address: P O BOX 4555 KWADUKUZA 4450
5)		ence Holder: NOT APPLICABLE APPLICABLE	6)	Existing Licence Holder Address: NOT APPLICABLE
7)	Type of app	lication: NEW OPERATING LICENCE	8)	Operating Licence Number: NOTAVAILABLE
9)	Vehicle Typ	e: MINIBUS	10)	1 X 15 (SEATED) + 0 (STANDING)
11)	Region: ILE	MBE		
12.1	Balcomb and drop		t into F idge to	
12.2	Balcomb Zinkwazi, set of rob	Fort Pearson Tugela, turn left to join D 258 pro	t to joir	er of Cato and Balcomb Street, turn left into n R102 proceed passing Newgeudeland, Darnal, and turn right into P459 proceed and turn left at the o off passengers and pick up passengers to Stanger
12.3				
12.4				
12.5	Balcomb picking u into Salt I Dolphin C Boulevard Compens traffic circ using Bal police sta into Stan	p and dropping off at Etete proceed to Shakask Rock Road cross N2 Freeway proceed pass Si Crescent Road ,join Ocean Drive, join Dolphin C d Road proceed and turn into taxi stop next to S sation Beach Road , turn left to join Hawkins Ro cle and turn left into Ballito business park ( drop lito Drive turn left to join N2 proceed turn left to titon, pass Stanger police station join Albert Lut ger taxi rank ( drop off and pick up passengers)	yht into raal ra zani sc Cresce Spar (d bad, lef oad, lef	R102 pass Ntshawini, Mellville, Groutville start ilway station ( pick and drop) proceed and turn left shool, pass Shell garage, pass Salt Rock Hotel ,join int proceed and turn right into Compensation Beach lrop off and pick up passengers), Return using 't into Ballito Drive pass Caltex garage proceed to a d pick up passengers) Return to Stanger taxi rank alt Rock Road, turn right to join R102 pass Umhlali reet , turn right into Balcomb Street and turn left
12.6	RIGHT IN PASSEN LEFT TO	ITO KING SHAKA STREET TURN LEFT INTO GERS PASS KWANYONGO SPAZA SHOP A	R74 F MAD RE TO	UNDUBE AND DROP OF PASSENGERS TURN EMKHAMBINI STOP AT MADUNDUBE, DROP



Department: Transport **Province of KwaZulu-Natal** 



OCT REGION: ALL

	REGION: ALL
12.7	Route 5.Stanger to Ballito BayFrom Stanger taxi rank at the corner of Cato and Balcomb Street, turn left into Balcomb Street , turn right into Gledowmill Road, turn right into R102 pass Ntshawini, Mellville, Groutville start picking up and dropping off at Etete proceed to Shakaskraal railway station (pick and drop) proceed and turn left into Salt Rock Road cross N2 Freeway proceed pass Sizani school, pass Shell garage, pass Salt Rock Hotel .join Dolphin Crescent Road ,join Ocean Drive, join Dolphin Crescent proceed and turn right into Compensation Beach Boulevard Road proceed and turn into taxi stop next to Spar (drop off and pick up passengers), Return using Compensation Beach Road , turn left to join Hawkins Road, left into Ballito Drive pass Caltex garage proceed to a traffic circle and turn left into Ballito business park (drop off and pick up passengers) Return to Stanger taxi rank using Ballito Drive turn left to join N2 proceed turn left to join Salt Rock Road, turn right to join R102 pass Umhlali police station, pass Stanger police station join Albert Luthuli Street , turn right into Balcomb Street and turn left into Stanger taxi rank (drop off and pick up passengers).
12.8	FROM STANGER TAXI RANK TURN LEFT INTO BALCOMB STREET, RIGHT INTO GLEDOW MILL ROAD TURN LEFT INTO R102 TURN RIGHT INTO R74 PROCEED TO BLYTHEDALE BEACH TO DROP OFF AND PICK UP PASSENGERS AND RETURN TO STANGER TAXI RANK ON THE SAMEROUTE.
12.9	FROM STANGER TAXI RANK TURN RIGHT INTO GLEDOW MILL ROAD, TURN RIGHT INTO R102 PROCEED ALONG R102 TURN LEFT AND PASS GROUTVILLE CLINIC PASS ALDENVILLE PRIMARY SCHOOL PASS THE CHARLOTEDALE RAILWAY STATION AT TURN LEFT TO CHARLOTEDALE INFORMAL SETTELMENT, PICK UP AND DROP PASSENGERS AND RETURN TO STANGER TAXI RANK ON THE SAME ROUTE.
12.10	FROM STANGER TAXI RANK RIGHT TO BALCOMB STREET LEFT TO CHIEF ALBERT STREET PROCEED PASSING STANGER POLICE STATION TURN RIGHT TO R102 PASSING CRANBROOK ROAD PROCEED ALONG CRANBOOK ROAD AND PASS ZILUNGISELE PRIOMARY SCHOOL AND MGIGIMBE PRIMARY SCHOOL BOTH ON THE LEFT AND AT CRANBROOK PICK AND DROP PASSENGERS AND RETURN TO STANGER TAXI RANK ON THE SAME ROUTE.
12.11	FROM STANGER TAXI RANK RIGHT INTO BALCOMB STREET LEFT INTO GLEDOMILL ROAD TURN RIGHT INTO KING SHAKA ROAD PROCEED ALONG DOESBURGH ROAD TURN LEFT TO P10 PASS SHAKAMBULA PASS EMPUMELELO CLINIC LEFT INTO DORINGKOP DROP AND PICK UP PASSENGERS AND RETURN ON TO STANGER TAXI RANK ON THE SAME ROUTE.
12.12	FROM STANGER TAXI RANK RIGHT BALCOMBE STREET TURN LEFT TO CHIEF ALBERT LUTHULI STREET PROCEED PASSING STANGER POLICE STATION TURN RIGHT TO R102 PROCEED ALONG R102TURN RIGHT ON COMPENSATION ROAD PROCEED TO DRIEFONTEIN TAXI RANK DROP AND PICK UP PASSENGERS AND RETURN TO STANGER TAXI RANK ON THE SAME ROUTE.
12.13	FROM STANGER TAXI RANK TURN LEFT TO BALCOMB STREET TURN RIGHT TO GLEDOW MILL TURN LEFT TO R102 NORTH, PROCEED STRAIGHT UNTIL TURN LEFT TO R34 TURN RIGHT TO UNNAMED ROAD AFTER MAXWELL TURN RIGHT TO COMMERCIAL ROAD AND TURN RIGHT INTO EMPANGENI B RANK. DROP OF AND PICK UP PASSENGERS AND RETURN TO STANGER TAXI RANK ON THE SAME ROUTE
12.14	FROM STANGER TAXI RANK TURN LEFT TO BALCOMB TURN RIGHT TO GLEDOW MILL ROAD, LEFT TO R102 TURN RIGHT TO JOIN R74 PROCEED STRAIGHT UNTIL YOU JOIN N2 SOUTH FREEWAY PROCEED AND TURN TO THE FIRST LEFT TURN OFF TURN RIGHT TO D226 AND CROSS OVER N2 FREEWAY, TURN TO THE FIRST RIGHT PALM LAND PASSING B&B TO ETHEMBENI TWO DROP OFF AND PICK UP PASSENGERS AND RETURN TO STANGER TAXI RANK ON THE SAME ROUTE
12.15	FROM STANGER TAXI RANK TURN LEFT TO BALCOMB STREET TURN RIGHT INTO GLEDOW MILL ROAD CROSS R102 THEN PROCEED ALONG GLEDOW MILL ROAD PASSING GLEDOW SUGAR MILL DROP OFF PASSENGERS TO GLEDOW MINI MARKET AND DROP OFF AND PICK UP PASSENGERS PROCEED TO GLEDOW MILL MINI MARKET AND DROP OFF AND PICK UP PASSENGERS AND RETURN TO STANGER TAXI RANK IN THE SAME ROUTE.
12.16	FROM STANGER TAXI RANK TURN LEFT INTO BELCOMB STREET TURN LEFT INTO GLEDOW MILL ROUTE, RIGHT INTO KING SHAKA STREET LEFT INTO R74, PROCEED AND TURN LEFT INTO DURBAN STREET INTO GREYTOWN TAXI RANK DROP OFF AND PICK UP PASSENGERS RETURN TO STANGER TAXI RANK ON THE SAME ROUTE.
12.17	FROM STANGER TAXI RANK TURN INTO BALCOMB STREET TURN LEFT INTO CHIEF ALBERT STREET PASSING STANGER POLICE STATIONTURN RIGHT TO JOIN R102 PASSING NONHLEVU HIGH SCHOOL AT GROUTVILLE DROP OFF AND PICK UP PASSENGER AND TURN RIGHT TO D393 AT GROUTVILLE DROP OFF AND PICK UP PASSENGERS AND RETURN TO STANGER TAXI RANK ON THE SAME ROUTE
12.18	FROM STANGER TAXI RANK TURN RIGHT TO BALCOMB STREET AND LEFT TO ALBERT LUTHULI STREET JOIN R102 PROCEED AND TURN RIGHT TO NOKUKHANYA LUTHULI STREET PASS LUTHULI MUSEUM TURN LEFT AT THE T JUNCTION PASS THE GRAVE YARD AT MELANDA TO DROP OF AND PICK UP PASSENGERS AND RETURN TO STANGER TAXI RANK ON THE SAME ROUTE.

	transport         Department:         Transport         Province of KwaZulu-Natal	GAZETTE LGKZNG44-2016- OCT REGION: ALL
12.19	FROM STANGER TAXI RANK RIGHT INTO BALCOMB STREET LE INTO KING SHAKA PROCEED INTO DOESBURG ROAD, LEFT INT PICK UP PASSENGERS AND RETURN TO STANGER TAXI RANK	O LINDELANI ROAD DROP OFF AND
12.20	FROM STANGER TAXI RANK LEFT ONTO BALCOMB STREET TU LEFT INTO R102 RIGHT INTO R74 PROCEED TO JOIN N2 NORTH PLAZA, PROCEED UNTIL TURN RIGHT TO JOIN TO JOIN R618 TO RIGHT INTO MTUBATUBA TAXI RANK, DROP OFF AND PICK UP THE SAME ROUTE.	H FREEWAY PASS MTHUNZINI TOLL URN LEFT TO INYATHI ROAD AND TURN
12.21	FROM STANGER TAXI RANK LEFT BALCOMB STREET, TURN RIG RIGHT TO R102 TURN RIGHT INTO NEW GEELERLAND AND DRO RETURN TO STANGER TYAXI RANK ON THE SAME ROUTE.	
12.22	FROM STANGER TAXI RANK TURN INTO BALCOMB STREET TU PASSING STANGER POLICE STATION TURN INTO R102 TURN R TO NKOBONGO TOWNSHIP DROP OFF AND PICK UP PASSENG RANK ON THE SAME ROUTE.	IGHT INTO CEMETERY ROAD PROCEED
12.23	FROM STANGER TAXI RANK TURN RIGHT TO BALCOMB STREE STREET PROCEED STANGER PASSING POLICE STATION JOIN CROSSING AND TURN RIGHT INTO NTSHAWINI AREA THEN LEF AND PICK PASSENGERS AND RETURN TO STANGER TAXI RAN	R102 TURN RIGHT AT GLEDOW FT AT MAGANGA COTTAGE TO DROP
12.24	FROM STANGER TAXI RANK TURN INTO BALCOMB STREET TU LEFT INTO R102 TURN LEFT TO DARNALL ROAD TURN LEFT AN NYATHIKAZI DROP OFF AND PICK UP PASSENGER AND RETUR SAME ROUTE	ID PROCEED NYATHIKAZI PROCEED TO
12.25	FROM STANGER TAXI RANK LEFT TO BALCOMB STREET TURN RIGHT TO KING SHAKA ROAD PROCEED ALONG DOESBURG RI AND DROP OFF PASSENGERS AND RETURN TO STANGER TAX	OAD TURN LEFT TO SANSOSI PICK UP
12.26	FROM STANGER TAXI RANK TURN INTO BALCOMB STREET TU PASSING STANGER POLICE STATION TURN INTO R102 INTO SH SCHOOL ROAD PROCEED TO NKOBONGO TOWNSHIP DROP OF RETURN TO STANGER TAXI RANK ON THE SAME ROUTE	AKASKRAAL CBD TURN RIGHT INTO
12.27	FROM STANGER TAXI RANK TURN LEFT TO BALCOMB STREET TURN RIGHT INTO KING SHAKA, TURN LEFT INTO MAHATMA G STREET ALONG SHAKAVILLE, DROP OFF PASSENGER AND PIC INTO SHAKAVILLE STREET LEFT TO SCHOOL STREET LEFT TO NOBAMBA RIGHT TO MFECANE AND DROP OFF AND PICK UP F STANGER TAXI RANK ON THE SAME ROUTE.	ANDI ROAD TURN RIGHT INTO CATO CK UP TURN LEFT TO BAUHINIA RIGHT MDIMA RIGHT TO MAFAVUKE, RIGHT TO
12.28	FROM STANGER TAXI RANK TURN LEFT TO BALCOMB STREET PROCEED AND TURN RIGHT TO JOIN R102 ALONG R102 TURN CROSSOVER N2 FREEWAY INTO SHEFIELD BEACH ROAD PRO OFF PASSENGERS PASSING CBD TO BP GARAGE TO SHEFIELI PASSENGERS AND RETURN TO STANGER TAXI RANK ON THE	LEFT SALT ROCK ROAD AND CEED SHEFIELD BEACH ROAD DROP D BEACH DROP OFF AND PICK UP
12.29	FROM STANGER TAXI RANK TURN INTO BALCOMB STREET TU PASSING STANGER POLICE STATION TURN INTO R102 TURN F SCHOOL TURN LEFT PROCEED TO SHOMBELA TOWNSHIP DRO RETURN TO STANGER TAXI RANK ON THE SAME ROUTE	RIGHT TO ZIHLABATHINI PASSING LLOYD
12.30	FROM STANGER TAXI RANK TURN LEFT INTO BALCOMB STREE ROAD TURN LEFT INTO R102 PROCEED TURN LEFT BDWOOD F HLOMENDLINI TOWNSHIP DROP OF AND PICK UP PASSENGER ON THE SAME ROUTE.	ROAD PASS BP GARAGE PROCEED
12.31	FROM STANGER TAXI RANK TURN INTO BALCOMB STREET TU PROCEED PASSING STANGER POLICE STATION TURN RIGHT F TOWNSHIP DROP OFF AND PICK UP PASSENGER AND RETURN ROUTE.	R102 PROCEED TUR4 RIGHT TETE
12.32	FROM STANGER TAXI RANK TURN LEFT TO BALCOMB STREET BEFORE PASSING GROUTVILLE HIGH SCHOOL THEN INTO D22 DROP OFF AND PICK UP PASSENGERS and RETURN TO STAND	6 AT THEMBENI ONE (MJOSTY STOP) TO



Department: Transport **Province of KwaZulu-Natal** 



OCT REGION: ALL

			transport Department: Transport Province of KwaZulu-Natal		GAZETTE LGKZNG44-2016- OCT REGION: ALL	
1)	Appl	lication N	lumber: APP0081687	2)	Gazette Number: LGKZNG44-2016-OCT	
3)	ID N	<b>O.</b> 84021	/I NGCAMU 95721089 STANGER TAXI OWNERS ASSOCIATION	4)	Applicant Address: P O B OX 4555 KWADUKUZA 4450	
5)		•	nce Holder: NOT APPLICABLE PPLICABLE	6)	Existing Licence Holder Address: NOT APPLICABLE	
7)	Туре	e of appli	cation: NEW OPERATING LICENCE	8)	Operating Licence Number: NOTAVAILABLE	
9)	Vehi	cle Type	MINIBUS	10)	1 X 15 (SEATED) + 0 (STANDING)	
11)	Regi	ion: ILEM	BE			
12.1	B a	alcomb S nd drop p		t into F idge to		
12.2	B Z S	alcomb S inkwazi, F et of robo	Fort Pearson Tugela, turn left to join D 258 pro	t to joir	er of Cato and Balcomb Street, turn left into n R102 proceed passing Newgeudeland, Darnal, and turn right into P459 proceed and turn left at the o off passengers and pick up passengers to Stanger	
12.3	ri L pi b	ght into B uthuli Stre roceed pa ecomes [	alcomb Street, turn left into Cato Street, turn eet, join R74 , pass Maphumulo, pass Kransk assing Seven Oak, pass New Hanover procee	right ir op and ed with et turn	ht at the corner of Cato and Balcomb Street, turn nto Mahtma Ghandi Street which becomes Albert proceed with R74 proceed and turn left into R33 R33 and turn left to Bhambatha Road which left to Pietermaritzburg taxi rank (drop off and pick	
12.4	B in pi C	Route 4.Stanger to ManguziFrom Stanger taxi rank at the corner of Cato Street and Balcomb Street, turn left into Balcomb Street, turn right into Gledowmill Road, turn left into R102 passing Mandini ,Gingindlovu and turn left into R66, turn right into R102 to Mthunzini, pass Mtunzini , pass Empangeni using R102 join N2 to Mtubatuba pass Hluhluwe, pass Mkhuze, turn right into P52/1 pass Jozini proceed and turn right into P55/2 proceed to Ophondweni and drop off passengers proceed and join R22, proceed until Manguzi then turn right into Manguzi taxi rank (Drop off and pick up passengers and back to Stanger taxi rank )				
12.5	5 Route 5.Stanger to Ballito BayFrom Stanger taxi rank at the corner of Cato and Balcomb Street, turn left into Balcomb Street, turn right into Gledowmill Road, turn right into R102 pass Ntshawini, Mellville, Groutville start picking up and dropping off at Etete proceed to Shakaskraal railway station (pick and drop) proceed and turn left into Salt Rock Road cross N2 Freeway proceed pass Sizani school, pass Shell garage, pass Salt Rock Hotel ,join Dolphin Crescent Road ,join Ocean Drive, join Dolphin Crescent proceed and turn right into Compensation Beach Boulevard Road proceed and turn left to join Hawkins Road, left into Ballito Drive pass Caltex garage proceed to a traffic circle and turn left into Ballito business park (drop off and pick up passengers) Return to Stanger taxi rank using Ballito Drive turn left to join N2 proceed turn left to join Salt Rock Road, turn right to join R102 pass Umhlali police station, pass Stanger police station join Albert Luthuli Street , turn right into Balcomb Street and turn left into Stanger taxi rank (drop off and pick up passengers).					
12.6	R P L	RIGHT INT ASSENG EFT TO (	TO KING SHAKA STREET TURN LEFT INTC ERS PASS KWANYONGO SPAZA SHOP A	) R74 F T MAD RE TO	UNDUBE AND DROP OF PASSENGERS TURN EMKHAMBINI STOP AT MADUNDUBE, DROP	



Department: Transport **Province of KwaZulu-Natal** 



OCT REGION: ALL

	REGION: ALL
12.7	Route 5.Stanger to Ballito BayFrom Stanger taxi rank at the corner of Cato and Balcomb Street, turn left into Balcomb Street , turn right into Gledowmill Road, turn right into R102 pass Ntshawini, Mellville, Groutville start picking up and dropping off at Etete proceed to Shakaskraal railway station ( pick and drop) proceed and turn left into Salt Rock Road cross N2 Freeway proceed pass Sizani school, pass Shell garage, pass Salt Rock Hotel ,join Dolphin Crescent Road ,join Ocean Drive, join Dolphin Crescent proceed and turn right into Compensation Beach Boulevard Road proceed and turn into taxi stop next to Spar (drop off and pick up passengers), Return using Compensation Beach Road , turn left to join Hawkins Road, left into Ballito Drive pass Caltex garage proceed to a traffic circle and turn left into Ballito business park ( drop off and pick up passengers) Return to Stanger taxi rank using Ballito Drive turn left to join N2 proceed turn left to join Salt Rock Road, turn right to join R102 pass Umhlali police station, pass Stanger police station join Albert Luthuli Street , turn right into Balcomb Street and turn left into Stanger taxi rank ( drop off and pick up passengers).
12.8	FROM STANGER TAXI RANK TURN LEFT INTO BALCOMB STREET, RIGHT INTO GLEDOW MILL ROAD TURN LEFT INTO R102 TURN RIGHT INTO R74 PROCEED TO BLYTHEDALE BEACH TO DROP OFF AND PICK UP PASSENGERS AND RETURN TO STANGER TAXI RANK ON THE SAMEROUTE.
12.9	FROM STANGER TAXI RANK TURN RIGHT INTO GLEDOW MILL ROAD, TURN RIGHT INTO R102 PROCEED ALONG R102 TURN LEFT AND PASS GROUTVILLE CLINIC PASS ALDENVILLE PRIMARY SCHOOL PASS THE CHARLOTEDALE RAILWAY STATION AT TURN LEFT TO CHARLOTEDALE INFORMAL SETTELMENT, PICK UP AND DROP PASSENGERS AND RETURN TO STANGER TAXI RANK ON THE SAME ROUTE.
12.10	FROM STANGER TAXI RANK RIGHT TO BALCOMB STREET LEFT TO CHIEF ALBERT STREET PROCEED PASSING STANGER POLICE STATION TURN RIGHT TO R102 PASSING CRANBROOK ROAD PROCEED ALONG CRANBOOK ROAD AND PASS ZILUNGISELE PRIOMARY SCHOOL AND MGIGIMBE PRIMARY SCHOOL BOTH ON THE LEFT AND AT CRANBROOK PICK AND DROP PASSENGERS AND RETURN TO STANGER TAXI RANK ON THE SAME ROUTE.
12.11	FROM STANGER TAXI RANK RIGHT INTO BALCOMB STREET LEFT INTO GLEDOMILL ROAD TURN RIGHT INTO KING SHAKA ROAD PROCEED ALONG DOESBURGH ROAD TURN LEFT TO P10 PASS SHAKAMBULA PASS EMPUMELELO CLINIC LEFT INTO DORINGKOP DROP AND PICK UP PASSENGERS AND RETURN ON TO STANGER TAXI RANK ON THE SAME ROUTE.
12.12	FROM STANGER TAXI RANK RIGHT BALCOMBE STREET TURN LEFT TO CHIEF ALBERT LUTHULI STREET PROCEED PASSING STANGER POLICE STATION TURN RIGHT TO R102 PROCEED ALONG R102TURN RIGHT ON COMPENSATION ROAD PROCEED TO DRIEFONTEIN TAXI RANK DROP AND PICK UP PASSENGERS AND RETURN TO STANGER TAXI RANK ON THE SAME ROUTE.
12.13	FROM STANGER TAXI RANK TURN LEFT TO BALCOMB STREET TURN RIGHT TO GLEDOW MILL TURN LEFT TO R102 NORTH, PROCEED STRAIGHT UNTIL TURN LEFT TO R34 TURN RIGHT TO UNNAMED ROAD AFTER MAXWELL TURN RIGHT TO COMMERCIAL ROAD AND TURN RIGHT INTO EMPANGENI B RANK. DROP OF AND PICK UP PASSENGERS AND RETURN TO STANGER TAXI RANK ON THE SAME ROUTE
12.14	FROM STANGER TAXI RANK TURN LEFT TO BALCOMB TURN RIGHT TO GLEDOW MILL ROAD, LEFT TO R102 TURN RIGHT TO JOIN R74 PROCEED STRAIGHT UNTIL YOU JOIN N2 SOUTH FREEWAY PROCEED AND TURN TO THE FIRST LEFT TURN OFF TURN RIGHT TO D226 AND CROSS OVER N2 FREEWAY, TURN TO THE FIRST RIGHT PALM LAND PASSING B&B TO ETHEMBENI TWO DROP OFF AND PICK UP PASSENGERS AND RETURN TO STANGER TAXI RANK ON THE SAME ROUTE
12.15	FROM STANGER TAXI RANK TURN LEFT TO BALCOMB STREET TURN RIGHT INTO GLEDOW MILL ROAD CROSS R102 THEN PROCEED ALONG GLEDOW MILL ROAD PASSING GLEDOW SUGAR MILL DROP OFF PASSENGERS TO GLEDOW MINI MARKET AND DROP OFF AND PICK UP PASSENGERS PROCEED TO GLEDOW MILL MINI MARKET AND DROP OFF AND PICK UP PASSENGERS AND RETURN TO STANGER TAXI RANK IN THE SAME ROUTE.
12.16	FROM STANGER TAXI RANK TURN LEFT INTO BELCOMB STREET TURN LEFT INTO GLEDOW MILL ROUTE, RIGHT INTO KING SHAKA STREET LEFT INTO R74, PROCEED AND TURN LEFT INTO DURBAN STREET INTO GREYTOWN TAXI RANK DROP OFF AND PICK UP PASSENGERS RETURN TO STANGER TAXI RANK ON THE SAME ROUTE.
12.17	FROM STANGER TAXI RANK TURN INTO BALCOMB STREET TURN LEFT INTO CHIEF ALBERT STREET PASSING STANGER POLICE STATIONTURN RIGHT TO JOIN R102 PASSING NONHLEVU HIGH SCHOOL AT GROUTVILLE DROP OFF AND PICK UP PASSENGER AND TURN RIGHT TO D393 AT GROUTVILLE DROP OFF AND PICK UP PASSENGERS AND RETURN TO STANGER TAXI RANK ON THE SAME ROUTE
12.18	FROM STANGER TAXI RANK TURN RIGHT TO BALCOMB STREET AND LEFT TO ALBERT LUTHULI STREET JOIN R102 PROCEED AND TURN RIGHT TO NOKUKHANYA LUTHULI STREET PASS LUTHULI MUSEUM TURN LEFT AT THE T JUNCTION PASS THE GRAVE YARD AT MELANDA TO DROP OF AND PICK UP PASSENGERS AND RETURN TO STANGER TAXI RANK ON THE SAME ROUTE.

	transport         Department:         Transport         Province of KwaZulu-Natal	GAZETTE LGKZNG44-2016- OCT REGION: ALL
12.19	FROM STANGER TAXI RANK RIGHT INTO BALCOMB STREET LE INTO KING SHAKA PROCEED INTO DOESBURG ROAD, LEFT INT PICK UP PASSENGERS AND RETURN TO STANGER TAXI RANK	TO LINDELANI ROAD DROP OFF AND
12.20	FROM STANGER TAXI RANK LEFT ONTO BALCOMB STREET TU LEFT INTO R102 RIGHT INTO R74 PROCEED TO JOIN N2 NORTH PLAZA, PROCEED UNTIL TURN RIGHT TO JOIN TO JOIN R618 T RIGHT INTO MTUBATUBA TAXI RANK, DROP OFF AND PICK UP THE SAME ROUTE.	H FREEWAY PASS MTHUNZINI TOLL URN LEFT TO INYATHI ROAD AND TURN
12.21	FROM STANGER TAXI RANK LEFT BALCOMB STREET, TURN RI RIGHT TO R102 TURN RIGHT INTO NEW GEELERLAND AND DRI RETURN TO STANGER TYAXI RANK ON THE SAME ROUTE.	GHT TO GLEDOW MILL ROAD TURN OP OFF AND PICK UP PASSENGERS AND
12.22	FROM STANGER TAXI RANK TURN INTO BALCOMB STREET TU PASSING STANGER POLICE STATION TURN INTO R102 TURN R TO NKOBONGO TOWNSHIP DROP OFF AND PICK UP PASSENG RANK ON THE SAME ROUTE.	RIGHT INTO CEMETERY ROAD PROCEED
12.23	FROM STANGER TAXI RANK TURN RIGHT TO BALCOMB STREE STREET PROCEED STANGER PASSING POLICE STATION JOIN CROSSING AND TURN RIGHT INTO NTSHAWINI AREA THEN LEI AND PICK PASSENGERS AND RETURN TO STANGER TAXI RAN	R102 TURN RIGHT AT GLEDOW FT AT MAGANGA COTTAGE TO DROP
12.24	FROM STANGER TAXI RANK TURN INTO BALCOMB STREET TU LEFT INTO R102 TURN LEFT TO DARNALL ROAD TURN LEFT AN NYATHIKAZI DROP OFF AND PICK UP PASSENGER AND RETUR SAME ROUTE	ND PROCEED NYATHIKAZI PROCEED TO
12.25	FROM STANGER TAXI RANK LEFT TO BALCOMB STREET TURN RIGHT TO KING SHAKA ROAD PROCEED ALONG DOESBURG R AND DROP OFF PASSENGERS AND RETURN TO STANGER TAX	OAD TURN LEFT TO SANSOSI PICK UP
12.26	FROM STANGER TAXI RANK TURN INTO BALCOMB STREET TU PASSING STANGER POLICE STATION TURN INTO R102 INTO SI SCHOOL ROAD PROCEED TO NKOBONGO TOWNSHIP DROP O RETURN TO STANGER TAXI RANK ON THE SAME ROUTE	HAKASKRAAL CBD TURN RIGHT INTO
12.27	FROM STANGER TAXI RANK TURN LEFT TO BALCOMB STREET TURN RIGHT INTO KING SHAKA, TURN LEFT INTO MAHATMA G, STREET ALONG SHAKAVILLE, DROP OFF PASSENGER AND PIC INTO SHAKAVILLE STREET LEFT TO SCHOOL STREET LEFT TO NOBAMBA RIGHT TO MFECANE AND DROP OFF AND PICK UP F STANGER TAXI RANK ON THE SAME ROUTE.	ANDI ROAD TURN RIGHT INTO CATO CK UP TURN LEFT TO BAUHINIA RIGHT MDIMA RIGHT TO MAFAVUKE, RIGHT TO
12.28	FROM STANGER TAXI RANK TURN LEFT TO BALCOMB STREET PROCEED AND TURN RIGHT TO JOIN R102 ALONG R102 TURN CROSSOVER N2 FREEWAY INTO SHEFIELD BEACH ROAD PRO OFF PASSENGERS PASSING CBD TO BP GARAGE TO SHEFIELI PASSENGERS AND RETURN TO STANGER TAXI RANK ON THE	LEFT SALT ROCK ROAD AND CEED SHEFIELD BEACH ROAD DROP D BEACH DROP OFF AND PICK UP
12.29	FROM STANGER TAXI RANK TURN INTO BALCOMB STREET TU PASSING STANGER POLICE STATION TURN INTO R102 TURN F SCHOOL TURN LEFT PROCEED TO SHOMBELA TOWNSHIP DRO RETURN TO STANGER TAXI RANK ON THE SAME ROUTE	RIGHT TO ZIHLABATHINI PASSING LLOYD
12.30	FROM STANGER TAXI RANK TURN LEFT INTO BALCOMB STREE ROAD TURN LEFT INTO R102 PROCEED TURN LEFT BDWOOD I HLOMENDLINI TOWNSHIP DROP OF AND PICK UP PASSENGER ON THE SAME ROUTE.	ROAD PASS BP GARAGE PROCEED
12.31	FROM STANGER TAXI RANK TURN INTO BALCOMB STREET TU PROCEED PASSING STANGER POLICE STATION TURN RIGHT F TOWNSHIP DROP OFF AND PICK UP PASSENGER AND RETURN ROUTE.	R102 PROCEED TUR4 RIGHT TETE
12.32	FROM STANGER TAXI RANK TURN LEFT TO BALCOMB STREET BEFORE PASSING GROUTVILLE HIGH SCHOOL THEN INTO D22 DROP OFF AND PICK UP PASSENGERS and RETURN TO STAND	6 AT THEMBENI ONE (MJOSTY STOP) TO



Department: Transport **Province of KwaZulu-Natal** 



OCT REGION: ALL

		Department: Transport Province of KwaZulu-Natal		GAZETTE LGKZNG44-2016- OCT REGION: ALL		
1)	Application	on Number: APP0081688	2)	Gazette Number: LGKZNG44-2016-OCT		
3)	ID NO. 84	: PM NGCAMU 02195721089 on: STANGER TAXI OWNERS ASSOCIATION	<b>4)</b>	Applicant Address: P O BOX 4555 KWADUKUZA 4450		
5)	•	Licence Holder: NOT APPLICABLE OT APPLICABLE	6)	Existing Licence Holder Address: NOT APPLICABLE		
7)	Type of a	pplication: NEW OPERATING LICENCE	8)	Operating Licence Number: NOTAVAILABLE		
9)	Vehicle T	ype: MINIBUS	10)	1 X 15 (SEATED) + 0 (STANDING)		
11)	Region: II	EMBE				
12.1	Balcon and dr		eft into F bridge to			
12.2	Route 2.Stanger to MandeniFrom Stanger taxi rank at the corner of Cato and Balcomb Street, turn left into Balcomb Street, turn right into Gledowmill Road, turn left to join R102 proceed passing Newgeudeland, Darnal, Zinkwazi, Fort Pearson Tugela, turn left to join D 258 proceed and turn right into P459 proceed and turn left at the set of robots, proceed and turn left into Mandeni taxi rank, drop off passengers and pick up passengers to Stange taxi rank using the same route.					
12.3	right in Luthuli procee becom	to Balcomb Street, turn left into Cato Street, tur Street, join R74 , pass Maphumulo, pass Krans d passing Seven Oak, pass New Hanover proc	rn right in skop and eed with reet turn	ht at the corner of Cato and Balcomb Street, turn nto Mahtma Ghandi Street which becomes Albert proceed with R74 proceed and turn left into R33 R33 and turn left to Bhambatha Road which left to Pietermaritzburg taxi rank (drop off and pick		
12.4	Balcon into Ré pass H Ophon	Route 4.Stanger to ManguziFrom Stanger taxi rank at the corner of Cato Street and Balcomb Street, turn left into Balcomb Street, turn right into Gledowmill Road, turn left into R102 passing Mandini ,Gingindlovu and turn left into R66, turn right into R102 to Mthunzini, pass Mtunzini , pass Empangeni using R102 join N2 to Mtubatuba pass Hluhluwe, pass Mkhuze, turn right into P52/1 pass Jozini proceed and turn right into P55/2 proceed to Ophondweni and drop off passengers proceed and join R22, proceed until Manguzi then turn right into Manguzi taxi rank( Drop off and pick up passengers and back to Stanger taxi rank )				
12.5	5 Route 5.Stanger to Ballito BayFrom Stanger taxi rank at the corner of Cato and Balcomb Street, turn left into Balcomb Street, turn right into Gledowmill Road, turn right into R102 pass Ntshawini, Mellville, Groutville start picking up and dropping off at Etete proceed to Shakaskraal railway station (pick and drop) proceed and turn left into Salt Rock Road cross N2 Freeway proceed pass Sizani school, pass Shell garage, pass Salt Rock Hotel ,join Dolphin Crescent Road ,join Ocean Drive, join Dolphin Crescent proceed and turn right into Compensation Beach Boulevard Road proceed and turn into taxi stop next to Spar (drop off and pick up passengers), Return using Compensation Beach Road, turn left to join Hawkins Road, left into Ballito Drive pass Caltex garage proceed to a traffic circle and turn left into Ballito business park (drop off and pick up passengers) Return to Stanger taxi rank using Ballito Drive turn left to join N2 proceed turn left to join Salt Rock Road, turn right to join R102 pass Umhlali police station, pass Stanger police station join Albert Luthuli Street, turn right into Balcomb Street and turn left into Stanger taxi rank (drop off and pick up passengers).					
12.6						



12.7

## transport

Department: Transport **Province of KwaZulu-Natal** 



OCT

#### Region: ALL Route 5.Stanger to Ballito BayFrom Stanger taxi rank at the corner of Cato and Balcomb Street, turn left into Balcomb Street, turn right into Gledowmill Road, turn right into R102 pass Ntshawini, Mellville, Groutville start picking up and dropping off at Etete proceed to Shakaskraal railway station ( pick and drop) proceed and turn left into Salt Rock Road cross N2 Freeway proceed pass Sizani school, pass Shell garage, pass Salt Rock Hotel ,join Dolphin Crescent Road ,join Ocean Drive, join Dolphin Crescent proceed and turn right into Compensation Beach Boulevard Road proceed and turn into taxi stop next to Spar (drop off and pick up passengers). Return using

	into Salt Rock Road cross N2 Freeway proceed pass Sizani school, pass Shell garage, pass Salt Rock Hotel ,join Dolphin Crescent Road ,join Ocean Drive, join Dolphin Crescent proceed and turn right into Compensation Beach Boulevard Road proceed and turn into taxi stop next to Spar (drop off and pick up passengers), Return using Compensation Beach Road , turn left to join Hawkins Road, left into Ballito Drive pass Caltex garage proceed to a traffic circle and turn left into Ballito business park (drop off and pick up passengers) Return to Stanger taxi rank using Ballito Drive turn left to join N2 proceed turn left to join Salt Rock Road, turn right to join R102 pass Umhlali police station, pass Stanger police station join Albert Luthuli Street , turn right into Balcomb Street and turn left into Stanger taxi rank (drop off and pick up passengers).
12.8	FROM STANGER TAXI RANK TURN LEFT INTO BALCOMB STREET, RIGHT INTO GLEDOW MILL ROAD TURN LEFT INTO R102 TURN RIGHT INTO R74 PROCEED TO BLYTHEDALE BEACH TO DROP OFF AND PICK UP PASSENGERS AND RETURN TO STANGER TAXI RANK ON THE SAMEROUTE.
12.9	FROM STANGER TAXI RANK TURN RIGHT INTO GLEDOW MILL ROAD, TURN RIGHT INTO R102 PROCEED ALONG R102 TURN LEFT AND PASS GROUTVILLE CLINIC PASS ALDENVILLE PRIMARY SCHOOL PASS THE CHARLOTEDALE RAILWAY STATION AT TURN LEFT TO CHARLOTEDALE INFORMAL SETTELMENT, PICK UP AND DROP PASSENGERS AND RETURN TO STANGER TAXI RANK ON THE SAME ROUTE.
12.10	FROM STANGER TAXI RANK RIGHT TO BALCOMB STREET LEFT TO CHIEF ALBERT STREET PROCEED PASSING STANGER POLICE STATION TURN RIGHT TO R102 PASSING CRANBROOK ROAD PROCEED ALONG CRANBOOK ROAD AND PASS ZILUNGISELE PRIOMARY SCHOOL AND MGIGIMBE PRIMARY SCHOOL BOTH ON THE LEFT AND AT CRANBROOK PICK AND DROP PASSENGERS AND RETURN TO STANGER TAXI RANK ON THE SAME ROUTE.
12.11	FROM STANGER TAXI RANK RIGHT INTO BALCOMB STREET LEFT INTO GLEDOMILL ROAD TURN RIGHT INTO KING SHAKA ROAD PROCEED ALONG DOESBURGH ROAD TURN LEFT TO P10 PASS SHAKAMBULA PASS EMPUMELELO CLINIC LEFT INTO DORINGKOP DROP AND PICK UP PASSENGERS AND RETURN ON TO STANGER TAXI RANK ON THE SAME ROUTE.
12.12	FROM STANGER TAXI RANK RIGHT BALCOMBE STREET TURN LEFT TO CHIEF ALBERT LUTHULI STREET PROCEED PASSING STANGER POLICE STATION TURN RIGHT TO R102 PROCEED ALONG R102TURN RIGHT ON COMPENSATION ROAD PROCEED TO DRIEFONTEIN TAXI RANK DROP AND PICK UP PASSENGERS AND RETURN TO STANGER TAXI RANK ON THE SAME ROUTE.
12.13	FROM STANGER TAXI RANK TURN LEFT TO BALCOMB STREET TURN RIGHT TO GLEDOW MILL TURN LEFT TO R102 NORTH, PROCEED STRAIGHT UNTIL TURN LEFT TO R34 TURN RIGHT TO UNNAMED ROAD AFTER MAXWELL TURN RIGHT TO COMMERCIAL ROAD AND TURN RIGHT INTO EMPANGENI B RANK. DROP OF AND PICK UP PASSENGERS AND RETURN TO STANGER TAXI RANK ON THE SAME ROUTE
12.14	FROM STANGER TAXI RANK TURN LEFT TO BALCOMB TURN RIGHT TO GLEDOW MILL ROAD, LEFT TO R102 TURN RIGHT TO JOIN R74 PROCEED STRAIGHT UNTIL YOU JOIN N2 SOUTH FREEWAY PROCEED AND TURN TO THE FIRST LEFT TURN OFF TURN RIGHT TO D226 AND CROSS OVER N2 FREEWAY, TURN TO THE FIRST RIGHT PALM LAND PASSING B&B TO ETHEMBENI TWO DROP OFF AND PICK UP PASSENGERS AND RETURN TO STANGER TAXI RANK ON THE SAME ROUTE
12.15	FROM STANGER TAXI RANK TURN LEFT TO BALCOMB STREET TURN RIGHT INTO GLEDOW MILL ROAD CROSS R102 THEN PROCEED ALONG GLEDOW MILL ROAD PASSING GLEDOW SUGAR MILL DROP OFF PASSENGERS TO GLEDOW MINI MARKET AND DROP OFF AND PICK UP PASSENGERS PROCEED TO GLEDOW MILL MINI MARKET AND DROP OFF AND PICK UP PASSENGERS AND RETURN TO STANGER TAXI RANK IN THE SAME ROUTE.
12.16	FROM STANGER TAXI RANK TURN LEFT INTO BELCOMB STREET TURN LEFT INTO GLEDOW MILL ROUTE, RIGHT INTO KING SHAKA STREET LEFT INTO R74, PROCEED AND TURN LEFT INTO DURBAN STREET INTO GREYTOWN TAXI RANK DROP OFF AND PICK UP PASSENGERS RETURN TO STANGER TAXI RANK ON THE SAME ROUTE.
12.17	FROM STANGER TAXI RANK TURN INTO BALCOMB STREET TURN LEFT INTO CHIEF ALBERT STREET PASSING STANGER POLICE STATIONTURN RIGHT TO JOIN R102 PASSING NONHLEVU HIGH SCHOOL AT GROUTVILLE DROP OFF AND PICK UP PASSENGER AND TURN RIGHT TO D393 AT GROUTVILLE DROP OFF AND PICK UP PASSENGERS AND RETURN TO STANGER TAXI RANK ON THE SAME ROUTE
12.18	FROM STANGER TAXI RANK TURN RIGHT TO BALCOMB STREET AND LEFT TO ALBERT LUTHULI STREET JOIN R102 PROCEED AND TURN RIGHT TO NOKUKHANYA LUTHULI STREET PASS LUTHULI MUSEUM TURN LEFT AT THE T JUNCTION PASS THE GRAVE YARD AT MELANDA TO DROP OF AND PICK UP PASSENGERS AND RETURN TO STANGER TAXI RANK ON THE SAME ROUTE.

	transport         Department:         Transport         Province of KwaZulu-Natal	GAZETTE LGKZNG44-2016- OCT REGION: ALL
12.19	FROM STANGER TAXI RANK RIGHT INTO BALCOMB STREET LE INTO KING SHAKA PROCEED INTO DOESBURG ROAD, LEFT IN PICK UP PASSENGERS AND RETURN TO STANGER TAXI RANK	TO LINDELANI ROAD DROP OFF AND
12.20	FROM STANGER TAXI RANK LEFT ONTO BALCOMB STREET TU LEFT INTO R102 RIGHT INTO R74 PROCEED TO JOIN N2 NORTH PLAZA, PROCEED UNTIL TURN RIGHT TO JOIN TO JOIN R618 T RIGHT INTO MTUBATUBA TAXI RANK, DROP OFF AND PICK UP THE SAME ROUTE.	H FREEWAY PASS MTHUNZINI TOLL URN LEFT TO INYATHI ROAD AND TURN
12.21	FROM STANGER TAXI RANK LEFT BALCOMB STREET, TURN RI RIGHT TO R102 TURN RIGHT INTO NEW GEELERLAND AND DR RETURN TO STANGER TYAXI RANK ON THE SAME ROUTE.	GHT TO GLEDOW MILL ROAD TURN OP OFF AND PICK UP PASSENGERS AND
12.22	FROM STANGER TAXI RANK TURN INTO BALCOMB STREET TU PASSING STANGER POLICE STATION TURN INTO R102 TURN F TO NKOBONGO TOWNSHIP DROP OFF AND PICK UP PASSENG RANK ON THE SAME ROUTE.	RIGHT INTO CEMETERY ROAD PROCEED
12.23	FROM STANGER TAXI RANK TURN RIGHT TO BALCOMB STREE STREET PROCEED STANGER PASSING POLICE STATION JOIN CROSSING AND TURN RIGHT INTO NTSHAWINI AREA THEN LE AND PICK PASSENGERS AND RETURN TO STANGER TAXI RAN	R102 TURN RIGHT AT GLEDOW FT AT MAGANGA COTTAGE TO DROP
12.24	FROM STANGER TAXI RANK TURN INTO BALCOMB STREET TU LEFT INTO R102 TURN LEFT TO DARNALL ROAD TURN LEFT AN NYATHIKAZI DROP OFF AND PICK UP PASSENGER AND RETUF SAME ROUTE	ND PROCEED NYATHIKAZI PROCEED TO
12.25	FROM STANGER TAXI RANK LEFT TO BALCOMB STREET TURN RIGHT TO KING SHAKA ROAD PROCEED ALONG DOESBURG R AND DROP OFF PASSENGERS AND RETURN TO STANGER TAX	OAD TURN LEFT TO SANSOSI PICK UP
12.26	FROM STANGER TAXI RANK TURN INTO BALCOMB STREET TU PASSING STANGER POLICE STATION TURN INTO R102 INTO SI SCHOOL ROAD PROCEED TO NKOBONGO TOWNSHIP DROP O RETURN TO STANGER TAXI RANK ON THE SAME ROUTE	HAKASKRAAL CBD TURN RIGHT INTO
12.27	FROM STANGER TAXI RANK TURN LEFT TO BALCOMB STREET TURN RIGHT INTO KING SHAKA, TURN LEFT INTO MAHATMA G STREET ALONG SHAKAVILLE, DROP OFF PASSENGER AND PIC INTO SHAKAVILLE STREET LEFT TO SCHOOL STREET LEFT TC NOBAMBA RIGHT TO MFECANE AND DROP OFF AND PICK UP F STANGER TAXI RANK ON THE SAME ROUTE.	ANDI ROAD TURN RIGHT INTO CATO CK UP TURN LEFT TO BAUHINIA RIGHT MDIMA RIGHT TO MAFAVUKE, RIGHT TO
12.28	FROM STANGER TAXI RANK TURN LEFT TO BALCOMB STREET PROCEED AND TURN RIGHT TO JOIN R102 ALONG R102 TURN CROSSOVER N2 FREEWAY INTO SHEFIELD BEACH ROAD PRO OFF PASSENGERS PASSING CBD TO BP GARAGE TO SHEFIEL PASSENGERS AND RETURN TO STANGER TAXI RANK ON THE	LEFT SALT ROCK ROAD AND CEED SHEFIELD BEACH ROAD DROP D BEACH DROP OFF AND PICK UP
12.29	FROM STANGER TAXI RANK TURN INTO BALCOMB STREET TU PASSING STANGER POLICE STATION TURN INTO R102 TURN I SCHOOL TURN LEFT PROCEED TO SHOMBELA TOWNSHIP DRO RETURN TO STANGER TAXI RANK ON THE SAME ROUTE	RIGHT TO ZIHLABATHINI PASSING LLOYD
12.30	FROM STANGER TAXI RANK TURN LEFT INTO BALCOMB STRE ROAD TURN LEFT INTO R102 PROCEED TURN LEFT BDWOOD HLOMENDLINI TOWNSHIP DROP OF AND PICK UP PASSENGER ON THE SAME ROUTE.	ROAD PASS BP GARAGE PROCEED
12.31	FROM STANGER TAXI RANK TURN INTO BALCOMB STREET TU PROCEED PASSING STANGER POLICE STATION TURN RIGHT F TOWNSHIP DROP OFF AND PICK UP PASSENGER AND RETURI ROUTE.	R102 PROCEED TUR4 RIGHT TETE
12.32	FROM STANGER TAXI RANK TURN LEFT TO BALCOMB STREET BEFORE PASSING GROUTVILLE HIGH SCHOOL THEN INTO D22 DROP OFF AND PICK UP PASSENGERS and RETURN TO STAND	26 AT THEMBENI ONE (MJOSTY STOP) TO



Department: Transport **Province of KwaZulu-Natal** 



OCT REGION: ALL

			<b>transport</b> Department: Transport <b>Province of KwaZulu-Natal</b>		GAZETTE LGKZNG44-2016- OCT REGION: ALL	
1)	Appli	ication N	lumber: APP0081714	2)	Gazette Number: LGKZNG44-2016-OCT	
3)	ID NO	<b>).</b> 84021	/I NGCAMU 95721089 STANGER TAXI OWNERS ASSOCIATION	4)	Applicant Address: P O BOX 4555 KWADUKUZA 4450	
5)			<b>nce Holder:</b> NOT APPLICABLE PPLICABLE	6)	Existing Licence Holder Address: NOT APPLICABLE	
7)	Туре	of appli	cation: NEW OPERATING LICENCE	8)	Operating Licence Number: NOTAVAILABLE	
9)	Vehic	cle Type	MINIBUS	10)	1 X 15 (SEATED) + 0 (STANDING)	
11)	Regio	on: ILEM	BE			
12.1	Ba an	alcomb S nd drop p		t into F idge to		
12.2	Ba Zii se	alcomb S nkwazi, F et of robo	Fort Pearson Tugela, turn left to join D 258 pro	t to joir	er of Cato and Balcomb Street, turn left into n R102 proceed passing Newgeudeland, Darnal, and turn right into P459 proceed and turn left at the o off passengers and pick up passengers to Stanger	
12.3	rig Lu pr be	ght into B uthuli Stre oceed pa ecomes D	alcomb Street, turn left into Cato Street, turn eet, join R74 , pass Maphumulo, pass Kransk assing Seven Oak, pass New Hanover procee	right ir op and ed with et turn	ht at the corner of Cato and Balcomb Street, turn nto Mahtma Ghandi Street which becomes Albert proceed with R74 proceed and turn left into R33 R33 and turn left to Bhambatha Road which left to Pietermaritzburg taxi rank (drop off and pick	
12.4	Ba int pa Oj	Route 4.Stanger to ManguziFrom Stanger taxi rank at the corner of Cato Street and Balcomb Street, turn left into Balcomb Street, turn right into Gledowmill Road, turn left into R102 passing Mandini ,Gingindlovu and turn left into R66, turn right into R102 to Mthunzini, pass Mtunzini , pass Empangeni using R102 join N2 to Mtubatuba pass Hluhluwe, pass Mkhuze, turn right into P52/1 pass Jozini proceed and turn right into P55/2 proceed to Ophondweni and drop off passengers proceed and join R22, proceed until Manguzi then turn right into Manguzi taxi rank (Drop off and pick up passengers and back to Stanger taxi rank )				
12.5	5 Route 5.Stanger to Ballito BayFrom Stanger taxi rank at the corner of Cato and Balcomb Street, turn left into Balcomb Street, turn right into Gledowmill Road, turn right into R102 pass Ntshawini, Mellville, Groutville start picking up and dropping off at Etete proceed to Shakaskraal railway station (pick and drop) proceed and turn left into Salt Rock Road cross N2 Freeway proceed pass Sizani school, pass Shell garage, pass Salt Rock Hotel ,join Dolphin Crescent Road ,join Ocean Drive, join Dolphin Crescent proceed and turn right into Compensation Beach Boulevard Road proceed and turn left to join Hawkins Road, left into Ballito Drive pass Caltex garage proceed to a traffic circle and turn left into Ballito business park (drop off and pick up passengers) Return to Stanger taxi rank using Ballito Drive turn left to join N2 proceed turn left to join Salt Rock Road, turn right to join R102 pass Umhlali police station, pass Stanger police station join Albert Luthuli Street, turn right into Balcomb Street and turn left into Stanger taxi rank (drop off and pick up passengers).					
12.6	RI P/ LE	IGHT INT ASSENG EFT TO (	O KING SHAKA STREET TURN LEFT INTO ERS PASS KWANYONGO SPAZA SHOP A	R74 F MAD RE TO	UNDUBE AND DROP OF PASSENGERS TURN EMKHAMBINI STOP AT MADUNDUBE, DROP	



Department: Transport **Province of KwaZulu-Natal** 



OCT REGION: ALL

12.7	Route 5.Stanger to Ballito BayFrom Stanger taxi rank at the corner of Cato and Balcomb Street, turn left into Balcomb Street, turn right into Gledowmill Road, turn right into R102 pass Ntshawini, Mellville, Groutville start picking up and dropping off at Etete proceed to Shakaskraal railway station ( pick and drop) proceed and turn left into Salt Rock Road cross N2 Freeway proceed pass Sizani school, pass Shell garage, pass Salt Rock Hotel ,join Dolphin Crescent Road ,join Ocean Drive, join Dolphin Crescent proceed and turn right into Compensation Beach Boulevard Road proceed and turn left to join Hawkins Road, left into Ballito Drive pass Caltex garage proceed to a traffic circle and turn left into Ballito business park ( drop off and pick up passengers) Return to Stanger taxi rank using Ballito Drive turn left to join N2 proceed turn left to join Salt Rock Road, turn right to join R102 pass Umhlali police station, pass Stanger police station join Albert Luthuli Street , turn right into Balcomb Street and turn left into Stanger taxi rank ( drop off and pick up passengers).
12.8	FROM STANGER TAXI RANK TURN LEFT INTO BALCOMB STREET, RIGHT INTO GLEDOW MILL ROAD TURN LEFT INTO R102 TURN RIGHT INTO R74 PROCEED TO BLYTHEDALE BEACH TO DROP OFF AND PICK UP PASSENGERS AND RETURN TO STANGER TAXI RANK ON THE SAMEROUTE.
12.9	FROM STANGER TAXI RANK TURN RIGHT INTO GLEDOW MILL ROAD, TURN RIGHT INTO R102 PROCEED ALONG R102 TURN LEFT AND PASS GROUTVILLE CLINIC PASS ALDENVILLE PRIMARY SCHOOL PASS THE CHARLOTEDALE RAILWAY STATION AT TURN LEFT TO CHARLOTEDALE INFORMAL SETTELMENT, PICK UP AND DROP PASSENGERS AND RETURN TO STANGER TAXI RANK ON THE SAME ROUTE.
12.10	FROM STANGER TAXI RANK RIGHT TO BALCOMB STREET LEFT TO CHIEF ALBERT STREET PROCEED PASSING STANGER POLICE STATION TURN RIGHT TO R102 PASSING CRANBROOK ROAD PROCEED ALONG CRANBOOK ROAD AND PASS ZILUNGISELE PRIOMARY SCHOOL AND MGIGIMBE PRIMARY SCHOOL BOTH ON THE LEFT AND AT CRANBROOK PICK AND DROP PASSENGERS AND RETURN TO STANGER TAXI RANK ON THE SAME ROUTE.
12.11	FROM STANGER TAXI RANK RIGHT INTO BALCOMB STREET LEFT INTO GLEDOMILL ROAD TURN RIGHT INTO KING SHAKA ROAD PROCEED ALONG DOESBURGH ROAD TURN LEFT TO P10 PASS SHAKAMBULA PASS EMPUMELELO CLINIC LEFT INTO DORINGKOP DROP AND PICK UP PASSENGERS AND RETURN ON TO STANGER TAXI RANK ON THE SAME ROUTE.
12.12	FROM STANGER TAXI RANK RIGHT BALCOMBE STREET TURN LEFT TO CHIEF ALBERT LUTHULI STREET PROCEED PASSING STANGER POLICE STATION TURN RIGHT TO R102 PROCEED ALONG R102TURN RIGHT ON COMPENSATION ROAD PROCEED TO DRIEFONTEIN TAXI RANK DROP AND PICK UP PASSENGERS AND RETURN TO STANGER TAXI RANK ON THE SAME ROUTE.
12.13	FROM STANGER TAXI RANK TURN LEFT TO BALCOMB STREET TURN RIGHT TO GLEDOW MILL TURN LEFT TO R102 NORTH, PROCEED STRAIGHT UNTIL TURN LEFT TO R34 TURN RIGHT TO UNNAMED ROAD AFTER MAXWELL TURN RIGHT TO COMMERCIAL ROAD AND TURN RIGHT INTO EMPANGENI B RANK. DROP OF AND PICK UP PASSENGERS AND RETURN TO STANGER TAXI RANK ON THE SAME ROUTE
12.14	FROM STANGER TAXI RANK TURN LEFT TO BALCOMB TURN RIGHT TO GLEDOW MILL ROAD, LEFT TO R102 TURN RIGHT TO JOIN R74 PROCEED STRAIGHT UNTIL YOU JOIN N2 SOUTH FREEWAY PROCEED AND TURN TO THE FIRST LEFT TURN OFF TURN RIGHT TO D226 AND CROSS OVER N2 FREEWAY, TURN TO THE FIRST RIGHT PALM LAND PASSING B&B TO ETHEMBENI TWO DROP OFF AND PICK UP PASSENGERS AND RETURN TO STANGER TAXI RANK ON THE SAME ROUTE
12.15	FROM STANGER TAXI RANK TURN LEFT TO BALCOMB STREET TURN RIGHT INTO GLEDOW MILL ROAD CROSS R102 THEN PROCEED ALONG GLEDOW MILL ROAD PASSING GLEDOW SUGAR MILL DROP OFF PASSENGERS TO GLEDOW MINI MARKET AND DROP OFF AND PICK UP PASSENGERS PROCEED TO GLEDOW MILL MINI MARKET AND DROP OFF AND PICK UP PASSENGERS AND RETURN TO STANGER TAXI RANK IN THE SAME ROUTE.
12.16	FROM STANGER TAXI RANK TURN LEFT INTO BELCOMB STREET TURN LEFT INTO GLEDOW MILL ROUTE, RIGHT INTO KING SHAKA STREET LEFT INTO R74, PROCEED AND TURN LEFT INTO DURBAN STREET INTO GREYTOWN TAXI RANK DROP OFF AND PICK UP PASSENGERS RETURN TO STANGER TAXI RANK ON THE SAME ROUTE.
12.17	FROM STANGER TAXI RANK TURN INTO BALCOMB STREET TURN LEFT INTO CHIEF ALBERT STREET PASSING STANGER POLICE STATIONTURN RIGHT TO JOIN R102 PASSING NONHLEVU HIGH SCHOOL AT GROUTVILLE DROP OFF AND PICK UP PASSENGER AND TURN RIGHT TO D393 AT GROUTVILLE DROP OFF AND PICK UP PASSENGERS AND RETURN TO STANGER TAXI RANK ON THE SAME ROUTE
12.18	FROM STANGER TAXI RANK TURN RIGHT TO BALCOMB STREET AND LEFT TO ALBERT LUTHULI STREET JOIN R102 PROCEED AND TURN RIGHT TO NOKUKHANYA LUTHULI STREET PASS LUTHULI MUSEUM TURN LEFT AT THE T JUNCTION PASS THE GRAVE YARD AT MELANDA TO DROP OF AND PICK UP PASSENGERS AND RETURN TO STANGER TAXI RANK ON THE SAME ROUTE.

	transport         Department:         Transport         Province of KwaZulu-Natal	GAZETTE LGKZNG44-2016- OCT REGION: ALL
12.19	FROM STANGER TAXI RANK RIGHT INTO BALCOMB STREET LE INTO KING SHAKA PROCEED INTO DOESBURG ROAD, LEFT INT PICK UP PASSENGERS AND RETURN TO STANGER TAXI RANK	TO LINDELANI ROAD DROP OFF AND
12.20	FROM STANGER TAXI RANK LEFT ONTO BALCOMB STREET TU LEFT INTO R102 RIGHT INTO R74 PROCEED TO JOIN N2 NORTH PLAZA, PROCEED UNTIL TURN RIGHT TO JOIN TO JOIN R618 T RIGHT INTO MTUBATUBA TAXI RANK, DROP OFF AND PICK UP THE SAME ROUTE.	H FREEWAY PASS MTHUNZINI TOLL URN LEFT TO INYATHI ROAD AND TURN
12.21	FROM STANGER TAXI RANK LEFT BALCOMB STREET, TURN RI RIGHT TO R102 TURN RIGHT INTO NEW GEELERLAND AND DRI RETURN TO STANGER TYAXI RANK ON THE SAME ROUTE.	GHT TO GLEDOW MILL ROAD TURN OP OFF AND PICK UP PASSENGERS AND
12.22	FROM STANGER TAXI RANK TURN INTO BALCOMB STREET TU PASSING STANGER POLICE STATION TURN INTO R102 TURN R TO NKOBONGO TOWNSHIP DROP OFF AND PICK UP PASSENG RANK ON THE SAME ROUTE.	RIGHT INTO CEMETERY ROAD PROCEED
12.23	FROM STANGER TAXI RANK TURN RIGHT TO BALCOMB STREE STREET PROCEED STANGER PASSING POLICE STATION JOIN CROSSING AND TURN RIGHT INTO NTSHAWINI AREA THEN LEI AND PICK PASSENGERS AND RETURN TO STANGER TAXI RAN	R102 TURN RIGHT AT GLEDOW FT AT MAGANGA COTTAGE TO DROP
12.24	FROM STANGER TAXI RANK TURN INTO BALCOMB STREET TU LEFT INTO R102 TURN LEFT TO DARNALL ROAD TURN LEFT AN NYATHIKAZI DROP OFF AND PICK UP PASSENGER AND RETUR SAME ROUTE	ND PROCEED NYATHIKAZI PROCEED TO
12.25	FROM STANGER TAXI RANK LEFT TO BALCOMB STREET TURN RIGHT TO KING SHAKA ROAD PROCEED ALONG DOESBURG R AND DROP OFF PASSENGERS AND RETURN TO STANGER TAX	OAD TURN LEFT TO SANSOSI PICK UP
12.26	FROM STANGER TAXI RANK TURN INTO BALCOMB STREET TU PASSING STANGER POLICE STATION TURN INTO R102 INTO SI SCHOOL ROAD PROCEED TO NKOBONGO TOWNSHIP DROP O RETURN TO STANGER TAXI RANK ON THE SAME ROUTE	HAKASKRAAL CBD TURN RIGHT INTO
12.27	FROM STANGER TAXI RANK TURN LEFT TO BALCOMB STREET TURN RIGHT INTO KING SHAKA, TURN LEFT INTO MAHATMA G, STREET ALONG SHAKAVILLE, DROP OFF PASSENGER AND PIC INTO SHAKAVILLE STREET LEFT TO SCHOOL STREET LEFT TO NOBAMBA RIGHT TO MFECANE AND DROP OFF AND PICK UP F STANGER TAXI RANK ON THE SAME ROUTE.	ANDI ROAD TURN RIGHT INTO CATO CK UP TURN LEFT TO BAUHINIA RIGHT MDIMA RIGHT TO MAFAVUKE, RIGHT TO
12.28	FROM STANGER TAXI RANK TURN LEFT TO BALCOMB STREET PROCEED AND TURN RIGHT TO JOIN R102 ALONG R102 TURN CROSSOVER N2 FREEWAY INTO SHEFIELD BEACH ROAD PRO OFF PASSENGERS PASSING CBD TO BP GARAGE TO SHEFIELI PASSENGERS AND RETURN TO STANGER TAXI RANK ON THE	LEFT SALT ROCK ROAD AND CEED SHEFIELD BEACH ROAD DROP D BEACH DROP OFF AND PICK UP
12.29	FROM STANGER TAXI RANK TURN INTO BALCOMB STREET TU PASSING STANGER POLICE STATION TURN INTO R102 TURN F SCHOOL TURN LEFT PROCEED TO SHOMBELA TOWNSHIP DRO RETURN TO STANGER TAXI RANK ON THE SAME ROUTE	RIGHT TO ZIHLABATHINI PASSING LLOYD
12.30	FROM STANGER TAXI RANK TURN LEFT INTO BALCOMB STREE ROAD TURN LEFT INTO R102 PROCEED TURN LEFT BDWOOD I HLOMENDLINI TOWNSHIP DROP OF AND PICK UP PASSENGER ON THE SAME ROUTE.	ROAD PASS BP GARAGE PROCEED
12.31	FROM STANGER TAXI RANK TURN INTO BALCOMB STREET TU PROCEED PASSING STANGER POLICE STATION TURN RIGHT F TOWNSHIP DROP OFF AND PICK UP PASSENGER AND RETURN ROUTE.	R102 PROCEED TUR4 RIGHT TETE
12.32	FROM STANGER TAXI RANK TURN LEFT TO BALCOMB STREET BEFORE PASSING GROUTVILLE HIGH SCHOOL THEN INTO D22 DROP OFF AND PICK UP PASSENGERS and RETURN TO STAND	6 AT THEMBENI ONE (MJOSTY STOP) TO



Department: Transport **Province of KwaZulu-Natal** 



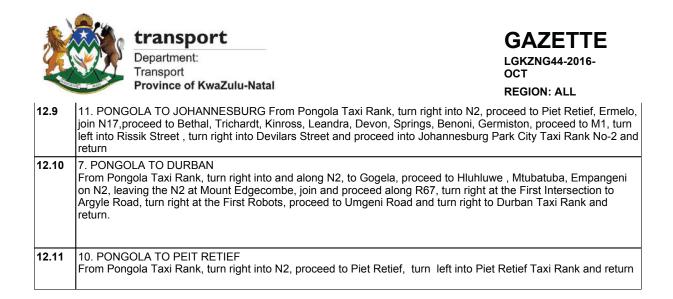
OCT REGION: ALL

5		transport			GAZETTE
2		Transport			LGKZNG44-2016- OCT
	AND	Province of KwaZulu-Natal			REGION: ALL
1)	Application I	Number: APP0081731	2)	Gazette Number: LG	KZNG44-2016-OCT
3)	Applicant: S. ID NO. 91031 Association:		4)	Applicant Address: MAPHEPHETHENI AF 010640 INANDA 4310	REA
5)	Existing Lice ID NO. 70040	ence Holder: MH XULU 945497083	6)	Existing Licence Hol 1268 MAMPENGANE INANDA, DURBAN KWAZULU-NATAL KWA-ZULU NATAL 4310	
7)	<b>Type of appl</b> TRANSFER	ication: RENEWAL AND NORMAL	8)		umber: LKNKZN0144202
		: NOT AVAILABLE	10)	1 X 13 (SEATED) + 0	(STANDING)
		ATER NORTH			
12.1	ROUTE 1				
12.2	<ul> <li>MAPHEPHETHENI TO DURBAN</li> <li>From approved Taxi Rank in Maphephetheni (Mbeje Store)on D1504 left into P718,right turn into P100,right turn into M27/P93,left turn into MR93/M25(kwaMashu Highway),into North Coast Road,into Umgeni Road,into Soldier Way Road and proceed into Soldier Way Taxi Rank.</li> <li>ALTERNATIVELY Umgeni Road,right into Leopold Street,right into Warwick Avenue,right into Alice Street,right into Soldiers Way Road and proceed into soldiers Way Taxi Rank.</li> <li>ALTERNATIVELY From Kwamashu Highway (M25),turn right into N2,left into N3 East Bound,left into Old Dutch Road,into Alice Street right into Soldiers Way Taxi Rank.</li> <li>OPHISWENI TO DURBAN</li> <li>From approved taxi Rank in Ophisweni on Umyeka Road (A3802)left into D1504 left into P718 right into P100 right into M27/P93 left into MR93/M25 (Kwamashu Highway),into North Coast Road into Umgeni Road right into</li> </ul>				
	Soldiers V ATERNAT	treet right into warwick Avenue right into Alice Vay Taxi Rank. IVELY From Kwamashu Highway (M25) turn r Alice Street right into Soldiers Way Road and	ightint	o N2,left into N3 East B	ound left into Old Dutch
12.3					eopold Štreet right into Soldiers way Taxi Rank. Bound into Old Dutch Road
12.4	4. ODADENI TO DURBAN From approved Taxi Rank in Odadeni Road (A3798)right into P718 right into P100 right into M27/P23,left into MR93/M25(Kwamashu Highway) into North Coast Road into Umgeni Road right into Leopold Street right into Warwick Avenue right into Alice Street right into Soldiers Way Road and proceed in Soldiers Taxi Rank. ALTERNATIVELY From Kamashu Highway (M25) turn right into N2 left into N3 East Bound left into Old Dutch into Alice Street right into Soldiers Way Road and proceed into Soldiers Way Taxi Rank.				
12.5	From app fischer roa	PHETHENI TO PINETOWN rovedTaxi Rank in Maphephetheni (Mbeje Stor ad,right into M33/Inanda Road,left into Old Mai ain Road,right into Anderson Road and procee	n Road	d in Hillcrest (drop-off ar	nd pick -up) left into M13,left
12.6	From app	PHETHENI TO INANDA roved Taxi Rank in Inanda Taxi Rank (Emtshel d proceed into Maphephetheni Taxi Rank (Mbe			100 left into P718 right into

Service and		<b>transport</b> Department: Transport Province of KwaZulu-Natal			GAZETTE LGKZNG44-2016- OCT REGION: ALL
1)	Application	Number: APP0081743	2)	Gazette Number: LGI	KZNG44-2016-OCT
	Applicant: C ID NO. 60032 Association ASSOC.		4)	Applicant Address: P O BOX 2057 INQUTHU 3135	
5)		ence Holder: NOT APPLICABLE APPLICABLE	6)	Existing Licence Hol NOT APPLICABLE	der Address:
7)	Type of appl	ication: NEW OPERATING LICENCE	8)	Operating Licence N LGKZN0203000060	umber:
9)	Vehicle Type	e: MINIBUS	10)	1 X 15 (SEATED) + 0	(STANDING)
11)	Region: UM2				
12.1		CHARTER SERVICEFROM NQUTHU TAXI R O PICKING UP OR SETTING DOWN OF PAS			PROVINCE OF KZN
12.2	2 ROUTE 3 FROM NQUTHU TO DURBAN From Nquthu Taxi Rank into and along R68 to Babanango, right into R34,passing through Melmoth, right into R1 passing through Eshowe, proceed along R66,right into R102 to Ngingindlovu and proceed to Stanger along R102,passing through Stanger and to N2,right into R1020/N2 and proceed direct to Durban into R102 into Umngeni Road (R102) setting down at Durban Station and proceed along Umngeni Road into Soldiers Way, rigl into Leopold Street, left into Market Street,right into Smith Street,right into Alice Street, left into Albert Street,right into Umngeni Road and return along Warwick Avenue, right into Alice Street, left into Albert Street,right into Umngeni Road and return to Nquthu along the forward route in reverse.				ceed to Stanger along urban into R102 into bad into Soldiers Way, right enue, into University
12.3	FROM NO From Nqu proceed to	ROUTE 5. FROM NQUTU TO NEWCASLE From Nquthu Taxi rank into and along into and along P54 to blood River,into R34(p41),into R37,left into N11 and proceed to Newcastle,into Allen Street at the last robot turn left and right to Newcastle Taxi rank return to Nquthu along the forward route in reverse.			
12.4	ROUTE 6. FROM NQUTHU TO EMONDLO From Nquthu to Emondlo Taxi rank along P54,turn off at Masondo Crossing which becomes R9 picking up and dropping off en route and return along the forward route in reverse.				
12.5	ROUTE 7. FROM NQUTHU TO VRYHEID From Nquthu into and along P54,turn off at Masondo Crossing which becomes R9,proceed along Mondlo/Gobinsimbi which becomes r14 and proceed to junction of Vryheid and Melmoth Roads which becomes R43 and proceed to Utrecht Street in Vryheid.at the first robot, turn right and short left Vryheid Taxi Rank and return along the forward route in reverse. RESTRICTIONS: RESTRICTED FROM PICKING UP OR SETTING DOWN AT MONDLO EITHER WAY.				
12.6	FROM NO From Nqu	QUTHU TO NKANDLA Ithu Taxi Rank into and along R68 to Fort louis, ng the forward route in reverse.	into ai	nd along P50-3 straight	to Nkandla Taxi Rank and

		<b>transport</b> Department: Transport Province of KwaZulu-Natal		GAZETTE LGKZNG44-2016- OCT REGION: ALL
12.7	FROM NC DUNDEE BY PASS PIENAAR ALONG B AND BALI TAXI RAN PROCEEI	ALONG VICTORIA STREET, IN NEWCASTLE AND PROCEEDII STREET (R543) INTO AND ALC OTHA STREET, LOMBARD STF FOUR TOWARDS HEIDELBERC IK AND PROCEED INTO AND A D DIRECT TO M2 INTO AND AL	ESBURG ED TO MNYANDU CROSSING TURI TO KAREL LANDMAN, JOINING R68 NG THROUGH VOLKRUST ALONG J DNG R23 TO STANDERTON,PASSIN REET, KROG STREET INTO R23 BY G, TURN RIGHT INTO N3, PROCEED LONG N17 TO GERMISTON TAXI R/ ONG N12,PEASE ROAD INTO BARA DRWARD ROUTE IN REVERSE.	B, RIGHT INTO AND LONG N11, JOUBERT STREET INTO DAN IG THROUGH STANDERTON, PASSING GREYLINGSTAD DIRECT INTO VOSLOORUS ANK, OFF LOADING ONLY AND
12.8	FROM NO	: ALTERNATIVE ROUTE QUTU TAXI RANK INTO R34 TO D AS IN ROUTE 1 ABOVE.	BLOODRIVER, BYPASSING UTREC	CHT,RIGHT INTO N11 AND
12.9	From Nqu	QUTHU TO EMPANGENI thu Taxi Rank along the same ro	ute as in 3above,up to Nkwalini along proceed direct to Empangeni Taxi Ra	

			transport Department: Transport Province of KwaZulu-Natal		L (	GAZETTE LGKZNG44-2016- DCT REGION: ALL
1)	Ар	plication N	lumber: APP0081783	2)	Gazette Number: LGK	ZNG44-2016-OCT
3)	ID I	NO. 73010	E MSEZANE 19656086 IKHWEZI LOCAL AND LONG DISTANCE TA	4)	Applicant Address: P. O. BOX 2405 RICHARDS BAY 3900	
5)		sting Lice NO. 61101	nce Holder: JT MSEZANE 95408084	6)	Existing Licence Hold P O BOX 2405 RICHARDS BAY 3900	er Address:
7)		<b>be of appli</b> ANSFER	cation: RENEWAL AND DECEASED	8)	Operating Licence Nu LGKZN0803000580	mber:
9)	Vel	hicle Type	: MINIBUS	10)	1 X 14 (SEATED) + 0 (	STANDING)
11)	Re	gion: ZULl	JLAND			
12.1		2. PONGOLA TO OVERWATCH From Pongola Taxi Rank, turn left join Naude Street, turn right to Onverwacht and return.				
12.2		PONGOLA TO PONGOLA SUGAR MILL From Pongola Taxi Rank, turn left join N2, proceed and turn right to Pongola Sugar Mill and return.				
12.3		PONGOLA TO KWANGWANASE From Pongola Taxi Rank, join N2 to Golela Crossing, turn left proceed to Golela Boarder Post and return to the Crossing, turn left join N2, proceed to Inkonkoni Crossing (Jozini Turn off), turn left joining Jozini Road and proceed to Jozini Town, proceed to Kwaskiiemelele Cross, turn right into Manguzi Road and proceed into Kwanganase Taxi Rank and return.				
12.4		PONGOLA TO NONGOMA From Pongola Taxi Rank, turn left into N2 and right into R66, proceed to Magudu Town and proceed to Nongoma Town and proceed into Ulundi City Complex Taxi Rank and return.				
12.5		6. PONGOLA TO VRYHEID From Pongola Taxi Rank turn left into N2 and right to R66, proceed to Magudu Town and turn right to R60 and proceed to Vryheid, R69, turn into Church Street in Vryheid, turn right into Cicil Emme Street, turn left into Utrech Street and proceed to Vryheid Taxi Rank and return.				
12.6		8. PONGOLA TO NEWCASTLE From Pongola Taxi Rank, turn right into N2, proceed and turn left join Commondale Road, turn left into R33 to Paulpiettersburg, Mpevane, Bloedriver, turn right into R34, proceed and turn left to Utrecht, join Madadeni Road, proceed to N11, turn right into Newcastle Taxi Rank and return.				
12.7		APPROVED DETAILED ROUTE DESCRIPTION IKHWEZI LOCAL & LONG DISTANCE TAXI ASSOCIATION NCONTSHANE TO PONGOLA From Ncotshane Taxi Rank B turn right to P343, proceed to Onverwacht Road, and turn right proceed to Naude Street; turn right into Pongola Taxi Rank and return.				
12.8		9. PONGOLA TO PIETERMARITZBURG From Pongola Taxi Rank, turn right into N2, proceed to Commondale, turn left into R33, to Paulpiettersburg, Vryheid, Bloodriver, Dundee, join R68 and proceed to N11, turn left into First Robots and proceed, turn right into R74, turn left into N3, proceed to Estcourt, Mooiriver, Howick, proceed and turn off to Greytown Road, turn right to the First Robots into Pietermaritzburg City and proceed to Church Street and return.				



		Department: Transport Province of KwaZulu-Natal		GAZETTE LGKZNG44-2016- OCT REGION: ALL		
1)	Applicatio	n Number: APP0081840	2)	Gazette Number: LGKZNG44-2016-OCT		
	ID NO. 731	SBP NXUMALO 1231086087 on: IKHWEZI LOCAL AND LONG DISTANCE TA	4)	Applicant Address: P. O. BOX 3982 PONGOLA 3170		
		icence Holder: BF NXUMALO 99195693084	6)	Existing Licence Holder Address: PO BOX 1203 PONGOLA		
				3170		
7)	Type of ap	pplication: DECEASED TRANSFER	8)	Operating Licence Number: LKNKZN012515	53	
9)	Vehicle Ty	<b>pe:</b> NOT AVAILABLE	10)	1 X 15 (SEATED) + 0 (STANDING)		
11)	Region: Z	JLULAND				
12.1	IKHWE 1. NCO From N Street;	EVED DETAILED ROUTE DESCRIPTION ZI LOCAL & LONG DISTANCE TAXI ASSOCIATI NTSHANE TO PONGOLA Icotshane Taxi Rank B turn right to P343, proceed turn right into Pongola Taxi Rank and return.		Dnverwacht Road, and turn right proceed to Nat	ude	
12.2	From F Crossin proceed	4. PONGOLA TO KWANGWANASE From Pongola Taxi Rank, join N2 to Golela Crossing, turn left proceed to Golela Boarder Post and return to the Crossing, turn left join N2, proceed to Inkonkoni Crossing (Jozini Turn off), turn left joining Jozini Road and proceed to Jozini Town, proceed to Kwaskiiemelele Cross, turn right into Manguzi Road and proceed into Kwanganase Taxi Rank and return.				
12.3	From F	5. PONGOLA TO NONGOMA From Pngola Taxi Rank, turn left into N2 and right into R66, proceed to Magudu Town and proceed to Nongoma Town and proceed into Ulundi City Complex Taxi Rank and return.				
12.4	From F proceed	6. PONGOLA TO VRYHEID From Pongola Taxi Rank turn left into N2 and right to R66, proceed to Magudu Town and turn right to R60 and proceed to Vryheid, R69, turn into Church Street in Vryheid, turn right into Cicil Emme Street, turn left into Utrecht Street and proceed to Vryheid Taxi Rank and return.				
12.5	From F on N2,	7. PONGOLA TO DURBAN From Pongola Taxi Rank, turn right into and along N2, to Gogela, proceed to Hluhluwe , Mtubatuba, Empangeni on N2, leaving the N2 at Mount Edgecombe, join and proceed along R67, turn right at the First Intersection to Argyle Road, turn right at the First Robots, proceed to Umgeni Road and turn right to Durban Taxi Rank and return.				
12.6	From F Paulpie	8. PONGOLA TO NEWCASTLE From Pongola Taxi Rank, turn right into N2, proceed and turn left join Commondale Road, turn left into R33 to Paulpiettersburg, Mpevane, Bloedriver, turn right into R34, proceed and turn left to Utrecht, join Madadeni Road, proceed to N11, turn right into Newcastle Taxi Rank and return.				

	transport         Department:         Transport         Province of KwaZulu-Natal	GAZETTE LGKZNG44-2016- OCT REGION: ALL		
12.7	9. PONGOLA TO PIETERMARITZBURG From Pongola Taxi Rank, turn right into N2, proceed to Commondale, turn left into R33, to Paulpiettersburg, Vryheid, Bloodriver, Dundee, join R68 and proceed to N11, turn left into First Robots and proceed, turn right into R74, turn left into N3, proceed to Estcourt, Mooiriver, Howick, proceed and turn off to Greytown Road, turn right to the First Robots into Pietermaritzburg City and proceed to Church Street and return			
12.8	10. PONGOLA TO PEIT RETIEF From Pongola Taxi Rank, turn right into N2, proceed to Piet Retief, turn left into Piet Retief Taxi Rank and return			
12.9	11. PONGOLA TO JOHANNESBURG From Pongola Taxi Rank, turn right into N2, proceed to Piet Retief, Ermelo, join N17,proceed to Bethal, Trichardt, Kinross, Leandra, Devon, Springs, Benoni, Germiston, proceed to M1, turn left into Rissik Street , turn right into Devilars Street and proceed into Johannesburg Park City Taxi Rank No-2 and return			
12.10	2. PONGOLA TO OVERWATCH From Pongola Taxi Rank, turn left join Naude Street, turn right to Onverwacht and return.			
12.11	3. PONGOLA TO PONGOLA SUGAR MILL From Pongola Taxi Rank, turn left join N2, proceed and turn right to Pongola	Sugar Mill and return		

		<b>transport</b> Department: Transport Province of KwaZulu-Natal		GAZETTE LGKZNG44-2016- OCT REGION: ALL	
1)	Application N	Number: APP0081841	2)	Gazette Number: LGKZNG44-2016-OCT	
3)	Applicant: SE ID NO. 73112	BP NXUMALO	4)	Applicant Address: P. O. BOX 3982 PONGOLA 3170	
5)	Existing Lice ID NO. 70091	nce Holder: BF NXUMALO 95693084	6)	Existing Licence Holder Address: PO BOX 1203 PONGOLA	
				3170	
7)	<b>Type of appli</b> TRANSFER	cation: RENEWAL AND DECEASED	8)	Operating Licence Number: LKNKZN0111942	
9)	Vehicle Type	: MINIBUS	10)	1 X 15 (SEATED) + 0 (STANDING)	
11)	Region: ZUL	ULAND			
12.1	<ul> <li>APPROVED DETAILED ROUTE DESCRIPTION IKHWEZI LOCAL &amp; LONG DISTANCE TAXI ASSOCIATION</li> <li>NCONTSHANE TO PONGOLA From Ncotshane Taxi Rank B turn right to P343, proceed to Onverwacht Road, and turn right proceed to Naude Street; turn right into Pongola Taxi Rank and return.</li> </ul>			;	
12.2	2 2. PONGOLA TO OVERWATCH From Pongola Taxi Rank, turn left join Naude Street, turn right to Onverwacht and return.				
12.3		DLA TO PONGOLA SUGAR MILL gola Taxi Rank, turn left join N2, proceed and	turn ri	ight to Pongola Sugar Mill and return	
12.4	From Pon Crossing, proceed to	DLA TO KWANGWANASE gola Taxi Rank, join N2 to Golela Crossing, tu turn left join N2, proceed to Inkonkoni Crossin o Jozini Town, proceed to Kwaskiiemelele Cros ise Taxi Rank and return.	g (Joz		
12.5	<ul> <li>5. PONGOLA TO NONGOMA</li> <li>From Pngola Taxi Rank, turn left into N2 and right into R66, proceed to Magudu Town and proceed to Nongoma Town and proceed into Ulundi City Complex Taxi Rank and return.</li> </ul>			I	
12.6	<ul> <li>6. PONGOLA TO VRYHEID</li> <li>From Pongola Taxi Rank turn left into N2 and right to R66, proceed to Magudu Town and turn right to R60 and proceed to Vryheid, R69, turn into Church Street in Vryheid, turn right into Cicil Emme Street, turn left into Utrecht Street and proceed to Vryheid Taxi Rank and return.</li> </ul>				
12.7	From Pon on N2, lea	7. PONGOLA TO DURBAN From Pongola Taxi Rank, turn right into and along N2, to Gogela, proceed to Hluhluwe, Mtubatuba, Empangeni on N2, leaving the N2 at Mount Edgecombe, join and proceed along R67, turn right at the First Intersection to Argyle Road, turn right at the First Robots, proceed to Umgeni Road and turn right to Durban Taxi Rank and return.			

X		<b>transport</b> Department: Transport Province of KwaZulu-Natal		GAZETTE LGKZNG44-2016- OCT REGION: ALL
12.8	From Po Paulpiette	OLA TO NEWCASTLE ngola Taxi Rank, turn right into N2, proceed a ersburg, Mpevane, Bloedriver, turn right into F o N11, turn right into Newcastle Taxi Rank an	R34, proceed and turn left to Ut	
12.9	From Po Vryheid, I R74, turn	OLA TO PIETERMARITZBURG ngola Taxi Rank, turn right into N2, proceed to Bloodriver, Dundee, join R68 and proceed to left into N3, proceed to Estcourt, Mooiriver, H st Robots into Pietermaritzburg City and proc	N11, turn left into First Robots lowick, proceed and turn off to	and proceed, turn right into Greytown Road, turn right
12.10		GOLA TO PEIT RETIEF ngola Taxi Rank, turn right into N2, proceed to	D Piet Retief, turn left into Piet	Retief Taxi Rank and return
12.11	From Por Kinross, L	GOLA TO JOHANNESBURG Igola Taxi Rank, turn right into N2, proceed to eandra, Devon, Springs, Benoni, Germiston, Street and proceed into Johannesburg Park C	proceed to M1, turn left into Ri	

		<b>transport</b> Department: Transport Province of KwaZulu-Natal		GAZETTE LGKZNG44-2016- OCT REGION: ALL	
1)	Application	Number: APP0081843	2)	Gazette Number: LGKZNG44-2016-OCT	
3)	ID NO. 7311	SBP NXUMALO 231086087 : IKHWEZI LOCAL AND LONG DISTANCE TA	4)	Applicant Address: PO BOX 3982 PONGOLA 3170	
5)	Existing Lic ID NO. 7009	ence Holder: BF NXUMALO 195693084	6)	Existing Licence Holder Address: PO BOX 1203 PONGOLA KWA ZULU-NATAL KWA-ZULU NATAL 3170	
7)	TRANSFER	lication: RENEWAL AND DECEASED	8)	Operating Licence Number: LKNKZN0111946	
9)	Vehicle Typ		10)	1 X 15 (SEATED) + 0 (STANDING)	
11) 12.1	11) Region: ZULULAND				
12.1	<ul> <li>APPROVED DETAILED ROUTE DESCRIPTION IKHWEZI LOCAL &amp; LONG DISTANCE TAXI ASSOCIATION</li> <li>NCONTSHANE TO PONGOLA From Ncotshane Taxi Rank B turn right to P343, proceed to Onverwacht Road, and turn right proceed to Naude Street; turn right into Pongola Taxi Rank and return.</li> </ul>				
12.2	2 2. PONGOLA TO OVERWATCH From Pongola Taxi Rank, turn left join Naude Street, turn right to Onverwacht and return.			t to Onverwacht and return.	
12.3		OLA TO PONGOLA SUGAR MILL ngola Taxi Rank, turn left join N2, proceed and	turn ri	ight to Pongola Sugar Mill and return	
12.4	From Po Crossing proceed t	OLA TO KWANGWANASE ngola Taxi Rank, join N2 to Golela Crossing, tu , turn left join N2, proceed to Inkonkoni Crossin to Jozini Town, proceed to Kwaskiiemelele Cros ase Taxi Rank and return.	iq (Joz	proceed to Golela Boarder Post and return to the zini Turn off), turn left joining Jozini Road and n right into Manguzi Road and proceed into	
12.5	<ul> <li>5. PONGOLA TO NONGOMA</li> <li>From Pngola Taxi Rank, turn left into N2 and right into R66, proceed to Magudu Town and proceed to Nongoma</li> <li>Town and proceed into Ulundi City Complex Taxi Rank and return.</li> </ul>				
12.6	<ul> <li>6. PONGOLA TO VRYHEID</li> <li>From Pongola Taxi Rank turn left into N2 and right to R66, proceed to Magudu Town and turn right to R60 and proceed to Vryheid, R69, turn into Church Street in Vryheid, turn right into Cicil Emme Street, turn left into Utrecht Street and proceed to Vryheid Taxi Rank and return.</li> </ul>				
12.7	From Po on N2, le	OLA TO DURBAN ngola Taxi Rank, turn right into and along N2, t aving the N2 at Mount Edgecombe, join and pr bad, turn right at the First Robots, proceed to U	oceed	ela, proceed to Hluhluwe , Mtubatuba, Empangeni d along R67, turn right at the First Intersection to ii Road and turn right to Durban Taxi Rank and	

X		<b>transport</b> Department: Transport Province of KwaZulu-Natal		GAZETTE LGKZNG44-2016- OCT REGION: ALL
12.8	From Poi Paulpiette	OLA TO NEWCASTLE ngola Taxi Rank, turn right into N2, proceed ersburg, Mpevane, Bloedriver, turn right into o N11, turn right into Newcastle Taxi Rank a	R34, proceed and turn left to U	
12.9	From Por Vryheid, E R74, turn	OLA TO PIETERMARITZBURG ngola Taxi Rank, turn right into N2, proceed Bloodriver, Dundee, join R68 and proceed to left into N3, proceed to Estcourt, Mooiriver, st Robots into Pietermaritzburg City and pro-	N11, turn left into First Robots Howick, proceed and turn off to	and proceed, turn right into Greytown Road, turn right
12.10		GOLA TO PEIT RETIEF ngola Taxi Rank, turn right into N2, proceed	to Piet Retief, turn left into Piet	Retief Taxi Rank and return
12.11	From Pon Kinross, L	GOLA TO JOHANNESBURG Igola Taxi Rank, turn right into N2, proceed t .eandra, Devon, Springs, Benoni, Germiston Street and proceed into Johannesburg Park (	, proceed to M1, turn left into Ri	

	<b>transport</b> Department: Transport Province of KwaZulu-Nat	al	GAZETTE LGKZNG44-2016- OCT REGION: ALL	
1)	Application Number: APP0081872	2)	Gazette Number: LGKZNG44-2016-OCT	
3)	Applicant: SI TWALA	4)	Applicant Address:	
0,	ID NO. 7502225630084 Association: NOT AVAILABLE	-)	PO. BOX 443 RICHARDS BAY 3900	
5)	Existing Licence Holder: NOT APPLICA ID NO. NOT APPLICABLE	BLE 6)	Existing Licence Holder Address: NOT APPLICABLE	
7)	Type of application: NEW OPERATING	LICENCE 8)	Operating Licence Number: NOTAVAILABLE	
9)	Vehicle Type: OTHER	10)	1 X 0 (SEATED)	
11)	Region: UTHUNGULU			
12.1	MANDLANZINI TO ALTON	KONINGA ROAD WITH	ITS ENTRANCE INTO THE TOWNSHIP AND ALL	
	THE ROADS IN THE TOWNSHIP, BACK INTO NKONINGA ROAD TO ITS ENTRANCE WHICH JUNCTION OF EAST CENTRAL ARTERIAL ALONG EAST CENTRAL ARTERIAI ACROSS INTO KRUGER RAND, BULLION BOULEVARD GULDENGRACHT BECOME CHALK LANE ALUMINA ALEE AND RETURN ALONG THE SAME ROUTE.			
12.2	MANDANZINI TO BRACKENHAM, MANDANZINI TO BRACKENHAM, FF	LIA TO ALL SCHOOL V	TO ITS JUNCTION NORTH CENTRAL IA FIBRO SA TO NORTH CENTRAL ARTERIAL, ALL SCHOOLS	
12.3	<ul> <li>ROUTE 6</li> <li>MANDANZINI TO ECO JUNCTION AND EMPANGENI</li> <li>FROM MANDLANZINI TO NKONINGA ROAD TO ITS JUNCTION WITH EAST CENTRAL ARTERIAL, TO ITS JUNCTION ON JOHN ROSS PARK TO ECO-JUNCTION PICK AND DROP. PROCEEDING TO EMPANGENI RAIL WITH TANNER ROAD TO JOHN ROSS HIGHWAY VIA MAXWELL STREET. PICK AND DROP TO EMPANGENI RANK.</li> <li>RETURN WITH PASSENGERS.</li> </ul>			
12.4	<ul> <li>ROUTE 4         MANDLANZINI TO MEERENSEE         MANDLANZINI TO MEERENSEE - FROM NKONINGA ROAD WITH ITS NTRANCE INTO THE TOWNSHIP AND ALL THE ROADS IN TNE TOWNSHIP , BACK NKONI-NGA ROAD TO ITS JUNCTION WITH EAST CENTRAL ALONG EAST CENTRAL ARTERIAL TO ITS JUNCTION WITH NORT-H CENTRAL ARTERIAL ALONG NORTH CENTRAL ARTERIAL TO JOHN ROSS, ALONG JONN NOIS HIBBERT DRIVER INTO DAVIDSON LANE ALKANSTRAND AND RETURN ALONG THE SAME WAY.     </li> </ul>			
12.5				



Department: Transport **Province of KwaZulu-Natal** 

GAZETTE

LGKZNG44-2016-OCT

**REGION: ALL** 

#### 12.6 ROUTE 2:

		<b>transport</b> Department: Transport <b>Province of KwaZulu-Natal</b>			GAZETTE LGKZNG44-2016- OCT REGION: ALL
1)	Application	Number: APP0081873	2)	Gazette Number: LG	KZNG44-2016-OCT
	Applicant: E ID NO. 6112	BHENGU CL	-) 4)	Applicant Address: PO BOX 70898 RICHARDSBAY	
5)		ence Holder: NOT APPLICABLE APPLICABLE	6)	3900 <b>Existing Licence Hol</b> NOT APPLICABLE	der Address:
7)	Type of app	lication: NEW OPERATING LICENCE	8)	Operating Licence N	umber: NOTAVAILABLE
9)	Vehicle Typ	e: OTHER	10)	1 X 0 (SEATED)	
11)	Region: UTH	HUNGULU			
12.1	2.1 ROUTE 3 MANDLANZINI TO ALTON MANDLANZINI TO ALTON - FROM NKONINGA ROAD WITH ITS ENTRANCE INTO THE TOWNSHIP AND AI THE ROADS IN THE TOWNSHIP, BACK INTO NKONINGA ROAD TO ITS ENTRANCE WHICH JUNCTION OI EAST CENTRAL ARTERIAL ALONG EAST CENTRAL ARTERIAI ACROSS INTO KRUGER RAND,. BULLION BOULEVARD GULDENGRACHT BECOME CHALK LANE ALUMINA ALEE AND RETURN ALONG THE SAME ROUTE.				CE WHICH JUNCTION OF UGER RAND, BULLION
12.2	MANDAN MANDAN ARTERIA	5 IZINI TO BRACKENHAM, IZINI TO BRACKENHAM, FROM NKONINGA F AL, TURN RIJNT VIA DAVALLIA TO ALL SCHO GHT TO AQUADENE SUBURB VIA AMMARN	OOL VI	A FIBRO SA TO NORT	
12.3	.3 ROUTE 6 MANDANZINI TO ECO JUNCTION AND EMPANGENI FROM MANDLANZINI TO NKONINGA ROAD TO ITS JUNCTION WITH EAST CENTRAL ARTERIAL, TO IT JUNCTION ON JOHN ROSS PARK TO ECO-JUNCTION PICK AND DROP. PROCEEDING TO EMPANGEN RAIL WITH TANNER ROAD TO JOHN ROSS HIGHWAY VIA MAXWELL STREET. PICK AND DROP TO EMPANGENI RANK. RETURN WITH PASSENGERS.		EDING TO EMPANGENI		
12.4	ROUTE 4 MANDLANZINI TO MEERENSEE MANDLANZINI TO MEERENSEE - FROM NKONINGA ROAD WITH ITS NTRANCE INTO THE TOWNSHIP AN ALL THE ROADS IN TNE TOWNSHIP, BACK NKONI-NGA ROAD TO ITS JUNCTION WITH EAST CENTRAL ALONG EAST CENTRAL ARTERIAL TO ITS JUNCTION WITH NORT-H CENTRAL ARTERIAL ALONG NORTI CENTRAL ARTERIAL TO JOHN ROSS, ALONG JONN NOIS HIBBERT DRIVER INTO DAVIDSON LANE ALKANSTRAND AND RETURN ALONG THE SAME WAY.				N WITH EAST CENTRAL RTERIAL ALONG NORTH
12.5	<ul> <li>ROUTE 1: MANDLANZINI TO RICHARDS BAY FROM MANDLANZINI AGRI-CULTURAL VILLAGE TO NKONINGA ROAD VIA AIRPORT AND MPUZAHILL PROCEEDING TO NKONIIGA AND TURN LEFT TO EAST CENTRAL ARTERIAL AND TURN RIGHT TO PREMIUM PROMENADE TURN RIGHT TO KRUGER RAND ROAD TO CBD RANK. ALSO FROM MANDLANZINI TO NKONINGA WITH VERBENA TO BULLION BOULEVARD TURN RIGHT TO KRUGER RA ROAD TO CBD RANK. RETURN WITH PASSENGERS AND BACK TO THE SAME DIRECTION.</li> </ul>				D TURN RIGHT TO ALSO FROM



Department: Transport **Province of KwaZulu-Natal** 

GAZETTE

LGKZNG44-2016-OCT

**REGION: ALL** 

#### 12.6 ROUTE 2:

		<b>transport</b> Department: Transport Province of KwaZulu-Natal		GAZETTE LGKZNG44-2016- OCT REGION: ALL	
1)	Application I	Number: APP0081874	2)	Gazette Number: LGKZNG44-2016-OCT	
3)	Applicant: S ID NO. 82092 Association:		4)	Applicant Address: PO BOX 71137 RICHARDS BAY 3900	
5)	Existing Lice ID NO. NOT /	ence Holder: NOT APPLICABLE APPLICABLE	6)	Existing Licence Holder Address: NOT APPLICABLE	
7)	Type of appl	ication: NEW OPERATING LICENCE	8)	Operating Licence Number: NOTAVAILABLE	
9)	Vehicle Type	: OTHER	10)	1 X 0 (SEATED)	
11)	1) Region: UTHUNGULU				
12.1	.1 ROUTE 1: MANDLANZINI TO RICHARDS BAY FROM MANDLANZINI AGRI-CULTURAL VILLAGE TO NKONINGA ROAD VIA AIRPORT AND MPUZAHILL PROCEEDING TO NKONIIGA AND TURN LEFT TO EAST CENTRAL ARTERIAL AND TURN RIGHT TO PREMIUM PROMENADE TURN RIGHT TO KRUGER RAND ROAD TO CBD RANK. ALSO FROM MANDLANZINI TO NKONINGA WITH VERBENA TO BULLION BOULEVARD TURN RIGHT TO KRUGER RAND ROAD TO CBD RANK. RETURN WITH PASSENGERS AND BACK TO THE SAME DIRECTION.				
12.2	MANDLAN MANDLAN TO NKON ALONG E	NZINI TO RICHTEC COLLEGE NZINI TO ARBORETUM RICHTEC COLLE IINGA, RETURN TO NKONINGA ROAD T	O ITS JUN TION WITI	DNINGA TO ALL THE ROADS AND COME BACK ICTION WITH EAST CENTRAL ARTERIAL, H ESSENWOOD WAY, ALONG ESSENWOOD N ALONG THE SAME ROUTES.	
12.3		NZINI TO ALTON			
	MANDLANZINI TO ALTON - FROM NKONINGA ROAD WITH ITS ENTRANCE INTO THE TOWNSHIP AND ALL THE ROADS IN THE TOWNSHIP, BACK INTO NKONINGA ROAD TO ITS ENTRANCE WHICH JUNCTION OF EAST CENTRAL ARTERIAL ALONG EAST CENTRAL ARTERIAI ACROSS INTO KRUGER RAND,. BULLION BOULEVARD GULDENGRACHT BECOME CHALK LANE ALUMINA ALEE AND RETURN ALONG THE SAME ROUTE.				
12.4	ROUTE 4 MANDLANZINI TO MEERENSEE MANDLANZINI TO MEERENSEE - FROM NKONINGA ROAD WITH ITS NTRANCE INTO THE TOWNSHIP AND ALL THE ROADS IN TNE TOWNSHIP, BACK NKONI-NGA ROAD TO ITS JUNCTION WITH EAST CENTRAL ALONG EAST CENTRAL ARTERIAL TO ITS JUNCTION WITH NORT-H CENTRAL ARTERIAL ALONG NORTH CENTRAL ARTERIAL TO JOHN ROSS, ALONG JONN NOIS HIBBERT DRIVER INTO DAVIDSON LANE ALKANSTRAND AND RETURN ALONG THE SAME WAY.				
12.5	MANDAN MANDAN ARTERIA	ZINI TO BRACKENHAM, ZINI TO BRACKENHAM, FROM NKONIN	CHOOL VI	A FIBRO SA TO NORTH CENTRAL ARTERIAL,	



Department: Transport **Province of KwaZulu-Natal** 

GAZETTE

LGKZNG44-2016-OCT

**REGION: ALL** 

#### 12.6 ROUTE 6

MANDANZINI TO ECO JUNCTION AND EMPANGENI FROM MANDLANZINI TO NKONINGA ROAD TO ITS JUNCTION WITH EAST CENTRAL ARTERIAL, TO ITS JUNCTION ON JOHN ROSS PARK TO ECO-JUNCTION PICK AND DROP. PROCEEDING TO EMPANGENI RAIL WITH TANNER ROAD TO JOHN ROSS HIGHWAY VIA MAXWELL STREET. PICK AND DROP TO EMPANGENI RANK. RETURN WITH PASSENGERS.

	bepartment Transport Province of			GAZETTE LGKZNG44-2016- OCT REGION: ALL
1)	Application Number: APP	0081875	2)	Gazette Number: LGKZNG44-2016-OCT
3)	Applicant: MA DLAMINI		_) 4)	Applicant Address:
-,	ID NO. 6708135416081 Association: NOT AVAILA	BLE	-,	PO BOX 71022 RICHARDS BAY 3900
5)	Existing Licence Holder: ID NO. NOT APPLICABLE	NOT APPLICABLE	6)	Existing Licence Holder Address: NOT APPLICABLE
7)	Type of application: NEW	OPERATING LICENCE	8)	Operating Licence Number: NOTAVAILABLE
9)	Vehicle Type: OTHER		10)	1 X 0 (SEATED)
11)	Region: UTHUNGULU			
12.1	MANDLANZINI TO ALT	ON - FROM NKONINGA RO		ITS ENTRANCE INTO THE TOWNSHIP AND ALL
	EAST CENTRAL ARTE	RIAL ALONG EAST CENTR	RAL ARTEF	OAD TO ITS ENTRANCE WHICH JUNCTION OF RIAI ACROSS INTO KRUGER RAND,. BULLION UMINA ALEE AND RETURN ALONG THE SAME
12.2	MANDANZINI TO BRAC MANDANZINI TO BRAC ARTERIAL, TURN RIJN	KENHAM, FROM NKONIN	CHOOL VI	TO ITS JUNCTION NORTH CENTRAL IA FIBRO SA TO NORTH CENTRAL ARTERIAL, ALL SCHOOLS
12.3	<ul> <li>ROUTE 6 MANDANZINI TO ECO JUNCTION AND EMPANGENI FROM MANDLANZINI TO NKONINGA ROAD TO ITS JUNCTION WITH EAST CENTRAL ARTERIAL, TO ITS JUNCTION ON JOHN ROSS PARK TO ECO-JUNCTION PICK AND DROP. PROCEEDING TO EMPANGENI RAIL WITH TANNER ROAD TO JOHN ROSS HIGHWAY VIA MAXWELL STREET. PICK AND DROP TO EMPANGENI RANK. RETURN WITH PASSENGERS.</li> </ul>			K AND DROP. PROCEEDING TO EMPANGENI
12.4	<ul> <li>ROUTE 4 MANDLANZINI TO MEERENSEE MANDLANZINI TO MEERENSEE - FROM NKONINGA ROAD WITH ITS NTRANCE INTO THE TOWNSHIP AND ALL THE ROADS IN TNE TOWNSHIP , BACK NKONI-NGA ROAD TO ITS JUNCTION WITH EAST CENTRAL ALONG EAST CENTRAL ARTERIAL TO ITS JUNCTION WITH NORT-H CENTRAL ARTERIAL ALONG NORTH CENTRAL ARTERIAL TO JOHN ROSS, ALONG JONN NOIS HIBBERT DRIVER INTO DAVIDSON LANE ALKANSTRAND AND RETURN ALONG THE SAME WAY.</li> </ul>			
12.5				



Department: Transport **Province of KwaZulu-Natal** 

GAZETTE

LGKZNG44-2016-OCT

**REGION: ALL** 

#### 12.6 ROUTE 2:

	bepartment: Transport Province of KwaZulu-Natal		GAZETTE LGKZNG44-2016- OCT REGION: ALL	
1)	Application Number: APP0081880	2)	Gazette Number: LGKZNG44-2016-OCT	
3)	Applicant: S ZUNGU ID NO. 8009245883080 Association: NOT AVAILABLE	4)	Applicant Address: PO BOX 899 EMPANGENI 3880	
5)	Existing Licence Holder: NOT APPLICABLE ID NO. NOT APPLICABLE	6)	Existing Licence Holder Address: NOT APPLICABLE	
7)	Type of application: NEW OPERATING LICENCE	8)	Operating Licence Number: NOTAVAILABLE	
9)	Vehicle Type: OTHER	10)	1 X 0 (SEATED)	
11)	Region: UTHUNGULU			
12.1	2.1 ROUTE 3 MANDLANZINI TO ALTON MANDLANZINI TO ALTON - FROM NKONINGA ROAD WITH ITS ENTRANCE INTO THE TOWNSHIP AND AL THE ROADS IN THE TOWNSHIP, BACK INTO NKONINGA ROAD TO ITS ENTRANCE WHICH JUNCTION OF EAST CENTRAL ARTERIAL ALONG EAST CENTRAL ARTERIAI ACROSS INTO KRUGER RAND,. BULLION BOULEVARD GULDENGRACHT BECOME CHALK LANE ALUMINA ALEE AND RETURN ALONG THE SAME ROUTE.			
12.2	ROUTE 5 MANDANZINI TO BRACKENHAM, MANDANZINI TO BRACKENHAM, FROM NKONING/ ARTERIAL, TURN RIJNT VIA DAVALLIA TO ALL SCI TURN RIGHT TO AQUADENE SUBURB VIA AMMAR	HOOL V	IA FIBRO SA TO NORTH CENTRAL ARTERIAL,	
12.3	<ul> <li>ROUTE 6 MANDANZINI TO ECO JUNCTION AND EMPANGENI FROM MANDLANZINI TO NKONINGA ROAD TO ITS JUNCTION WITH EAST CENTRAL ARTERIAL, TO ITS JUNCTION ON JOHN ROSS PARK TO ECO-JUNCTION PICK AND DROP. PROCEEDING TO EMPANGENI RAIL WITH TANNER ROAD TO JOHN ROSS HIGHWAY VIA MAXWELL STREET. PICK AND DROP TO EMPANGENI RANK. RETURN WITH PASSENGERS.</li> </ul>			
12.4	4 ROUTE 4 MANDLANZINI TO MEERENSEE MANDLANZINI TO MEERENSEE - FROM NKONINGA ROAD WITH ITS NTRANCE INTO THE TOWNSHIP AND ALL THE ROADS IN TNE TOWNSHIP, BACK NKONI-NGA ROAD TO ITS JUNCTION WITH EAST CENTRAL ALONG EAST CENTRAL ARTERIAL TO ITS JUNCTION WITH NORT-H CENTRAL ARTERIAL ALONG NORTH CENTRAL ARTERIAL TO JOHN ROSS, ALONG JONN NOIS HIBBERT DRIVER INTO DAVIDSON LANE ALKANSTRAND AND RETURN ALONG THE SAME WAY.			
12.5				



Department: Transport **Province of KwaZulu-Natal** 

GAZETTE

LGKZNG44-2016-OCT

**REGION: ALL** 

#### 12.6 ROUTE 2:

	Depa Tran	artment: sport ince of KwaZulu-Natal		GAZETTE LGKZNG44-2016- OCT REGION: ALL
1)	Application Numb	er: APP0081881	2)	Gazette Number: LGKZNG44-2016-OCT
3)	Applicant: SG SHA		_, 4)	Applicant Address:
3)	ID NO. 8807095520 Association: NOT	086	<del>4</del> )	PO BOX 71170 RICHARDS BAY 3900
5)	Existing Licence H ID NO. NOT APPLIC	Iolder: NOT APPLICABLE CABLE	6)	Existing Licence Holder Address: NOT APPLICABLE
7)	Type of application	1: NEW OPERATING LICENCE	8)	Operating Licence Number: NOTAVAILABLE
9)	Vehicle Type: OTH	ER	10)	1 X 0 (SEATED)
11)	Region: UTHUNGL	ILU		
12.1	MANDLANZINI			
	MANDLANZINI TO ALTON - FROM NKONINGA ROAD WITH ITS ENTRANCE INTO THE TOWNSHIP AND ALL THE ROADS IN THE TOWNSHIP, BACK INTO NKONINGA ROAD TO ITS ENTRANCE WHICH JUNCTION OF EAST CENTRAL ARTERIAL ALONG EAST CENTRAL ARTERIAI ACROSS INTO KRUGER RAND,. BULLION BOULEVARD GULDENGRACHT BECOME CHALK LANE ALUMINA ALEE AND RETURN ALONG THE SAME ROUTE.			
12.2	MANDANZINI T MANDANZINI T ARTERIAL, TUF		SCHOOL VI	TO ITS JUNCTION NORTH CENTRAL IA FIBRO SA TO NORTH CENTRAL ARTERIAL, ALL SCHOOLS
12.3	<ul> <li>ROUTE 6</li> <li>MANDANZINI TO ECO JUNCTION AND EMPANGENI</li> <li>FROM MANDLANZINI TO NKONINGA ROAD TO ITS JUNCTION WITH EAST CENTRAL ARTERIAL, TO ITS JUNCTION ON JOHN ROSS PARK TO ECO-JUNCTION PICK AND DROP. PROCEEDING TO EMPANGENI RAIL WITH TANNER ROAD TO JOHN ROSS HIGHWAY VIA MAXWELL STREET. PICK AND DROP TO EMPANGENI RANK.</li> <li>RETURN WITH PASSENGERS.</li> </ul>			K AND DROP. PROCEEDING TO EMPANGENI
12.4	<ul> <li>ROUTE 4</li> <li>MANDLANZINI TO MEERENSEE</li> <li>MANDLANZINI TO MEERENSEE - FROM NKONINGA ROAD WITH ITS NTRANCE INTO THE TOWNSHIP AND ALL THE ROADS IN TNE TOWNSHIP , BACK NKONI-NGA ROAD TO ITS JUNCTION WITH EAST CENTRAL ALONG EAST CENTRAL ARTERIAL TO ITS JUNCTION WITH NORT-H CENTRAL ARTERIAL ALONG NORTH CENTRAL ARTERIAL TO JOHN ROSS, ALONG JONN NOIS HIBBERT DRIVER INTO DAVIDSON LANE ALKANSTRAND AND RETURN ALONG THE SAME WAY.</li> </ul>			
12.5				



Department: Transport **Province of KwaZulu-Natal** 

GAZETTE

LGKZNG44-2016-OCT

**REGION: ALL** 

#### 12.6 ROUTE 2:

	Dep Trai	ansport partment: hsport vince of KwaZulu-Natal		GAZETTE LGKZNG44-2016- OCT REGION: ALL
1)	Application Num	APP0081892	2)	Gazette Number: LGKZNG44-2016-OCT
			,	
3)	Applicant: SJ MD ID NO. 650529532 Association: NOT	4083	4)	Applicant Address: PO BOX 915 RICHARDS BAY 3900
5)	Existing Licence ID NO. NOT APPL	Holder: NOT APPLICABLE ICABLE	6)	Existing Licence Holder Address: NOT APPLICABLE
7)	Type of application	n: NEW OPERATING LICENCE	8)	Operating Licence Number: NOTAVAILABLE
9)	Vehicle Type: OT	HER	10)	1 X 0 (SEATED)
11)	Region: UTHUNG	ULU		
12.1	MANDLANZINI		AD WITH	ITS ENTRANCE INTO THE TOWNSHIP AND ALL
	MANDLANZINI TO ALTON - FROM NKONINGA ROAD WITH ITS ENTRANCE INTO THE TOWNSHIP AND AI THE ROADS IN THE TOWNSHIP, BACK INTO NKONINGA ROAD TO ITS ENTRANCE WHICH JUNCTION OI EAST CENTRAL ARTERIAL ALONG EAST CENTRAL ARTERIAI ACROSS INTO KRUGER RAND,. BULLION BOULEVARD GULDENGRACHT BECOME CHALK LANE ALUMINA ALEE AND RETURN ALONG THE SAME ROUTE.			
12.2	2 ROUTE 5 MANDANZINI TO BRACKENHAM, MANDANZINI TO BRACKENHAM, FROM NKONINGA ROAD TO ITS JUNCTION NORTH CENTRAL ARTERIAL, TURN RIJNT VIA DAVALLIA TO ALL SCHOOL VIA FIBRO SA TO NORTH CENTRAL ARTERIAL, TURN RIGHT TO AQUADENE SUBURB VIA AMMARNIA TO ALL SCHOOLS			A FIBRO SA TO NORTH CENTRAL ARTERIAL,
12.3	MANDANZINI FROM MANDL JUNCTION ON RAIL WITH TA EMPANGENI F	ROUTE 6 MANDANZINI TO ECO JUNCTION AND EMPANGENI FROM MANDLANZINI TO NKONINGA ROAD TO ITS JUNCTION WITH EAST CENTRAL ARTERIAL, TO ITS JUNCTION ON JOHN ROSS PARK TO ECO-JUNCTION PICK AND DROP. PROCEEDING TO EMPANGENI RAIL WITH TANNER ROAD TO JOHN ROSS HIGHWAY VIA MAXWELL STREET. PICK AND DROP TO EMPANGENI RANK. RETURN WITH PASSENGERS.		
12.4	ROUTE 4 MANDLANZINI TO MEERENSEE MANDLANZINI TO MEERENSEE - FROM NKONINGA ROAD WITH ITS NTRANCE INTO THE TOWNSHIP AND ALL THE ROADS IN TNE TOWNSHIP, BACK NKONI-NGA ROAD TO ITS JUNCTION WITH EAST CENTRAL ALONG EAST CENTRAL ARTERIAL TO ITS JUNCTION WITH NORT-H CENTRAL ARTERIAL ALONG NORTH CENTRAL ARTERIAL TO JOHN ROSS, ALONG JONN NOIS HIBBERT DRIVER INTO DAVIDSON LANE ALKANSTRAND AND RETURN ALONG THE SAME WAY.			
12.5	ALKANSTRAND AND RETURN ALONG THE SAME WAY. ROUTE 1: MANDLANZINI TO RICHARDS BAY FROM MANDLANZINI AGRI-CULTURAL VILLAGE TO NKONINGA ROAD VIA AIRPORT AND MPUZAHILL PROCEEDING TO NKONIIGA AND TURN LEFT TO EAST CENTRAL ARTERIAL AND TURN RIGHT TO PREMIUM PROMENADE TURN RIGHT TO KRUGER RAND ROAD TO CBD RANK. ALSO FROM MANDLANZINI TO NKONINGA WITH VERBENA TO BULLION BOULEVARD TURN RIGHT TO KRUGER RAND ROAD TO CBD RANK. RETURN WITH PASSENGERS AND BACK TO THE SAME DIRECTION.			



Department: Transport **Province of KwaZulu-Natal** 

GAZETTE

LGKZNG44-2016-OCT

**REGION: ALL** 

#### 12.6 ROUTE 2:

	Depar Trans	nsport tment: port ice of KwaZulu-Natal		GAZETTE LGKZNG44-2016- OCT REGION: ALL
1)	Application Number	· APP0081893	2)	Gazette Number: LGKZNG44-2016-OCT
3)	Applicant: HT NJILC		2) 4)	Applicant Address:
3)	ID NO. 65042156500 Association: NOT A	81	÷)	PO BOX 50486 RICHARDS BAY 3900
5)	Existing Licence Ho ID NO. NOT APPLIC	Ider: NOT APPLICABLE ABLE	6)	Existing Licence Holder Address: NOT APPLICABLE
7)	Type of application:	NEW OPERATING LICENCE	8)	Operating Licence Number: NOTAVAILABLE
9)	Vehicle Type: OTHE	R	10)	1 X 0 (SEATED)
11)	Region: UTHUNGUL	U		
12.1	MANDLANZINI T			
	MANDLANZINI TO ALTON - FROM NKONINGA ROAD WITH ITS ENTRANCE INTO THE TOWNSHIP AND AL THE ROADS IN THE TOWNSHIP, BACK INTO NKONINGA ROAD TO ITS ENTRANCE WHICH JUNCTION OF EAST CENTRAL ARTERIAL ALONG EAST CENTRAL ARTERIAI ACROSS INTO KRUGER RAND,. BULLION BOULEVARD GULDENGRACHT BECOME CHALK LANE ALUMINA ALEE AND RETURN ALONG THE SAME ROUTE.			
12.2	2 ROUTE 5 MANDANZINI TO BRACKENHAM, MANDANZINI TO BRACKENHAM, FROM NKONINGA ROAD TO ITS JUNCTION NORTH CENTRAL ARTERIAL, TURN RIJNT VIA DAVALLIA TO ALL SCHOOL VIA FIBRO SA TO NORTH CENTRAL ARTERIAL, TURN RIGHT TO AQUADENE SUBURB VIA AMMARNIA TO ALL SCHOOLS			IA FIBRO SA TO NORTH CENTRAL ARTERIAL,
12.3	MANDANZINI TO FROM MANDLAN JUNCTION ON JO RAIL WITH TANN EMPANGENI RAI	ROUTE 6 MANDANZINI TO ECO JUNCTION AND EMPANGENI FROM MANDLANZINI TO NKONINGA ROAD TO ITS JUNCTION WITH EAST CENTRAL ARTERIAL, TO ITS JUNCTION ON JOHN ROSS PARK TO ECO-JUNCTION PICK AND DROP. PROCEEDING TO EMPANGENI RAIL WITH TANNER ROAD TO JOHN ROSS HIGHWAY VIA MAXWELL STREET. PICK AND DROP TO EMPANGENI RANK. RETURN WITH PASSENGERS.		
12.4	ROUTE 4 MANDLANZINI TO MEERENSEE MANDLANZINI TO MEERENSEE - FROM NKONINGA ROAD WITH ITS NTRANCE INTO THE TOWNSHIP AND ALL THE ROADS IN TNE TOWNSHIP, BACK NKONI-NGA ROAD TO ITS JUNCTION WITH EAST CENTRAL ALONG EAST CENTRAL ARTERIAL TO ITS JUNCTION WITH NORT-H CENTRAL ARTERIAL ALONG NORTH CENTRAL ARTERIAL TO JOHN ROSS, ALONG JONN NOIS HIBBERT DRIVER INTO DAVIDSON LANE ALKANSTRAND AND RETURN ALONG THE SAME WAY.			
12.5	ALKANSTRAND AND RETURN ALONG THE SAME WAY. ROUTE 1: MANDLANZINI TO RICHARDS BAY FROM MANDLANZINI AGRI-CULTURAL VILLAGE TO NKONINGA ROAD VIA AIRPORT AND MPUZAHILL PROCEEDING TO NKONIIGA AND TURN LEFT TO EAST CENTRAL ARTERIAL AND TURN RIGHT TO PREMIUM PROMENADE TURN RIGHT TO KRUGER RAND ROAD TO CBD RANK. ALSO FROM MANDLANZINI TO NKONINGA WITH VERBENA TO BULLION BOULEVARD TURN RIGHT TO KRUGER RAND ROAD TO CBD RANK. RETURN WITH PASSENGERS AND BACK TO THE SAME DIRECTION.			



Department: Transport **Province of KwaZulu-Natal** 

GAZETTE

LGKZNG44-2016-OCT

**REGION: ALL** 

#### 12.6 ROUTE 2:

	transport Department: Transport Province of KwaZulu-Natal		GAZETTE LGKZNG44-2016- OCT		
			REGION: ALL		
1) 3)	Application Number: APP0081895 Applicant: GZ ZUNGU ID NO. 5603085745087 Association: NOT AVAILABLE	2) 4)	Gazette Number: LGKZNG44-2016-OCT Applicant Address: PO BOX 71137 RICHARDS BAY KWA ZULU NATAL		
			3900		
5)	Existing Licence Holder: NOT APPLICABLE ID NO. NOT APPLICABLE	6)	Existing Licence Holder Address: NOT APPLICABLE		
7)	Type of application: NEW OPERATING LICENCE	8)	<b>Operating Licence Number:</b> NOTAVAILABLE		
9)	Vehicle Type: OTHER	10)	1 X 0 (SEATED)		
11)	Region: UTHUNGULU				
12.1	ROUTE 3 MANDLANZINI TO ALTON				
	MANDLANZINI TO ALTON - FROM NKONINGA RO THE ROADS IN THE TOWNSHIP, BACK INTO NKO EAST CENTRAL ARTERIAL ALONG EAST CENTR BOULEVARD GULDENGRACHT BECOME CHALK ROUTE.	ONINGA R RAL ARTEF	OAD TO ITS ENTRANCE WHICH JUNCTION OF RIAI ACROSS INTO KRUGER RAND,. BULLION		
12.2	2 ROUTE 5 MANDANZINI TO BRACKENHAM, MANDANZINI TO BRACKENHAM, FROM NKONINGA ROAD TO ITS JUNCTION NORTH CENTRAL ARTERIAL, TURN RIJNT VIA DAVALLIA TO ALL SCHOOL VIA FIBRO SA TO NORTH CENTRAL ARTERIAL, TURN RIGHT TO AQUADENE SUBURB VIA AMMARNIA TO ALL SCHOOLS				
12.3	<ul> <li>ROUTE 6</li> <li>MANDANZINI TO ECO JUNCTION AND EMPANGENI</li> <li>FROM MANDLANZINI TO NKONINGA ROAD TO ITS JUNCTION WITH EAST CENTRAL ARTERIAL, TO ITS JUNCTION ON JOHN ROSS PARK TO ECO-JUNCTION PICK AND DROP. PROCEEDING TO EMPANGENI RAIL WITH TANNER ROAD TO JOHN ROSS HIGHWAY VIA MAXWELL STREET. PICK AND DROP TO EMPANGENI RANK.</li> <li>RETURN WITH PASSENGERS.</li> </ul>				
12.4	ROUTE 4 MANDLANZINI TO MEERENSEE MANDLANZINI TO MEERENSEE - FROM NKONIN ALL THE ROADS IN TNE TOWNSHIP , BACK NKC ALONG EAST CENTRAL ARTERIAL TO ITS JUNC CENTRAL ARTERIAL TO JOHN ROSS, ALONG JC ALKANSTRAND AND RETURN ALONG THE SAM	ONI-NGA R TION WIT	OAD TO ITS JUNCTION WITH EAST CENTRAL H NORT-H CENTRAL ARTERIAL ALONG NORTH		
12.5	ROUTE 1: MANDLANZINI TO RICHARDS BAY FROM MANDLANZINI AGRI-CULTURAL VILLAGE PROCEEDING TO NKONIIGA AND TURN LEFT TO PREMIUM PROMENADE TURN RIGHT TO KRUGI MANDLANZINI TO NKONINGA WITH VERBENA T ROAD TO CBD RANK. RETURN WITH PASSENGERS AND BACK TO TH	O EAST CE ER RAND O BULLIO	ENTRAL ARTERIAL AND TURN RIGHT TO ROAD TO CBD RANK. ALSO FROM N BOULEVARD TURN RIGHT TO KRUGER RAND		



Department: Transport **Province of KwaZulu-Natal** 

GAZETTE

LGKZNG44-2016-OCT

**REGION: ALL** 

#### 12.6 ROUTE 2:

		transport Department: Transport Province of KwaZulu-Natal		GAZETTE LGKZNG44-2016- OCT REGION: ALL		
1)	Application N	umber: APP0081896	2)	Gazette Number: LGKZNG44-2016-OCT		
3)	Applicant: PB ID NO. 500531 Association: N		4)	Applicant Address: PO BOX 970 RICHARDS BAY 3900		
5)	Existing Licer ID NO. NOT A	ICE HOIDER: NOT APPLICABLE PPLICABLE	6)	Existing Licence Holder Address: NOT APPLICABLE		
7)	Type of applic	ation: NEW OPERATING LICENCE	8)	Operating Licence Number: NOTAVAILABLE		
9)	Vehicle Type:	OTHER	10)	1 X 0 (SEATED)		
-	Region: UTHU	INGULU				
12.1	2.1 ROUTE 3 MANDLANZINI TO ALTON MANDLANZINI TO ALTON - FROM NKONINGA ROAD WITH ITS ENTRANCE INTO THE TOWNSHIP AND ALL THE ROADS IN THE TOWNSHIP, BACK INTO NKONINGA ROAD TO ITS ENTRANCE WHICH JUNCTION OF EAST CENTRAL ARTERIAL ALONG EAST CENTRAL ARTERIAI ACROSS INTO KRUGER RAND,. BULLION BOULEVARD GULDENGRACHT BECOME CHALK LANE ALUMINA ALEE AND RETURN ALONG THE SAME ROUTE.					
12.2	ROUTE 5 MANDANZINI TO BRACKENHAM, MANDANZINI TO BRACKENHAM, FROM NKONINGA ROAD TO ITS JUNCTION NORTH CENTRAL ARTERIAL, TURN RIJNT VIA DAVALLIA TO ALL SCHOOL VIA FIBRO SA TO NORTH CENTRAL ARTERIAL, TURN RIGHT TO AQUADENE SUBURB VIA AMMARNIA TO ALL SCHOOLS					
12.3	3 ROUTE 4 MANDLANZINI TO MEERENSEE MANDLANZINI TO MEERENSEE - FROM NKONINGA ROAD WITH ITS NTRANCE INTO THE TOWNSHIP AND ALL THE ROADS IN TNE TOWNSHIP, BACK NKONI-NGA ROAD TO ITS JUNCTION WITH EAST CENTRAL ALONG EAST CENTRAL ARTERIAL TO ITS JUNCTION WITH NORT-H CENTRAL ARTERIAL ALONG NORTH CENTRAL ARTERIAL TO JOHN ROSS, ALONG JONN NOIS HIBBERT DRIVER INTO DAVIDSON LANE ALKANSTRAND AND RETURN ALONG THE SAME WAY.					
12.4	ROUTE 1: MANDLANZINI TO RICHARDS BAY FROM MANDLANZINI AGRI-CULTURAL VILLAGE TO NKONINGA ROAD VIA AIRPORT AND MPUZAHILL PROCEEDING TO NKONIIGA AND TURN LEFT TO EAST CENTRAL ARTERIAL AND TURN RIGHT TO PREMIUM PROMENADE TURN RIGHT TO KRUGER RAND ROAD TO CBD RANK. ALSO FROM MANDLANZINI TO NKONINGA WITH VERBENA TO BULLION BOULEVARD TURN RIGHT TO KRUGER RAND ROAD TO CBD RANK. RETURN WITH PASSENGERS AND BACK TO THE SAME DIRECTION.					
12.5	ROUTE 2: MANDLANZINI TO RICHTEC COLLEGE MANDLANZINI TO ARBORETUM RICHTEC COLLEGE - NKONINGA TO ALL THE ROADS AND COME BACK TO NKONINGA, RETURN TO NKONINGA ROAD TO ITS JUNCTION WITH EAST CENTRAL ARTERIAL, ALONG EAST CENTRAL ARTERIAL TO ITS JUNCTION WITH ESSENWOOD WAY, ALONG ESSENWOOD WAY VIA RICHARDIA TO RICHTEC COLLEGE AND RETURN ALONG THE SAME ROUTES.					



Department: Transport **Province of KwaZulu-Natal** 

GAZETTE

LGKZNG44-2016-OCT

**REGION: ALL** 

#### 12.6 ROUTE 6

MANDANZINI TO ECO JUNCTION AND EMPANGENI FROM MANDLANZINI TO NKONINGA ROAD TO ITS JUNCTION WITH EAST CENTRAL ARTERIAL, TO ITS JUNCTION ON JOHN ROSS PARK TO ECO-JUNCTION PICK AND DROP. PROCEEDING TO EMPANGENI RAIL WITH TANNER ROAD TO JOHN ROSS HIGHWAY VIA MAXWELL STREET. PICK AND DROP TO EMPANGENI RANK. RETURN WITH PASSENGERS.

			<b>transport</b> Department: Transport Province of KwaZulu-Natal			GAZETTE LGKZNG44-2016- OCT REGION: ALL
1)	Ар	plication N	Number: APP0081897	2)	Gazette Number: LG	KZNG44-2016-OCT
3)	١D ا	<b>NO</b> . 73050	BUYAZI BS 75661088 NOT AVAILABLE	4)	Applicant Address: BOX70805 RICHARDS BAY	
5)			nce Holder: NOT APPLICABLE APPLICABLE	6)	3900 <b>Existing Licence Hol</b> e NOT APPLICABLE	der Address:
7)	Туј	pe of appli	cation: NEW OPERATING LICENCE	8)	Operating Licence N	umber: NOTAVAILABLE
9)		hicle Type		10)	1 X 0 (SEATED)	
11)		gion: UTH	UNGULU			
12.1				<del>.</del>		
		THE ROAI	IZINI TO ALTON - FROM NKONINGA ROAD ' DS IN THE TOWNSHIP, BACK INTO NKONIN NTRAL ARTERIAL ALONG EAST CENTRAL A RD GULDENGRACHT BECOME CHALK LAN	IGA R	OAD TO ITS ENTRANC	CE WHICH JUNCTION OF UGER RAND,. BULLION
12.2		MANDANZ ARTERIAL	ZINI TO BRACKENHAM, ZINI TO BRACKENHAM, FROM NKONINGA F -, TURN RIJNT VIA DAVALLIA TO ALL SCHO SHT TO AQUADENE SUBURB VIA AMMARNI	OL VI	A FIBRO SA TO NORT	
12.3	<ul> <li>ROUTE 6</li> <li>MANDANZINI TO ECO JUNCTION AND EMPANGENI</li> <li>FROM MANDLANZINI TO NKONINGA ROAD TO ITS JUNCTION WITH EAST CENTRAL ARTERIAL, TO ITS JUNCTION ON JOHN ROSS PARK TO ECO-JUNCTION PICK AND DROP. PROCEEDING TO EMPANGENI RAIL WITH TANNER ROAD TO JOHN ROSS HIGHWAY VIA MAXWELL STREET. PICK AND DROP TO EMPANGENI RANK.</li> <li>RETURN WITH PASSENGERS.</li> </ul>					DING TO EMPANGENI
12.4	ROUTE 4 MANDLANZINI TO MEERENSEE MANDLANZINI TO MEERENSEE - FROM NKONINGA ROAD WITH ITS NTRANCE INTO THE TOWNSHIP AND ALL THE ROADS IN TNE TOWNSHIP, BACK NKONI-NGA ROAD TO ITS JUNCTION WITH EAST CENTRAL ALONG EAST CENTRAL ARTERIAL TO ITS JUNCTION WITH NORT-H CENTRAL ARTERIAL ALONG NORTH CENTRAL ARTERIAL TO JOHN ROSS, ALONG JONN NOIS HIBBERT DRIVER INTO DAVIDSON LANE ALKANSTRAND AND RETURN ALONG THE SAME WAY.					
12.5	<ul> <li>ROUTE 1:</li> <li>MANDLANZINI TO RICHARDS BAY</li> <li>FROM MANDLANZINI AGRI-CULTURAL VILLAGE TO NKONINGA ROAD VIA AIRPORT AND MPUZAHILL</li> <li>PROCEEDING TO NKONIIGA AND TURN LEFT TO EAST CENTRAL ARTERIAL AND TURN RIGHT TO</li> <li>PREMIUM PROMENADE TURN RIGHT TO KRUGER RAND ROAD TO CBD RANK. ALSO FROM</li> <li>MANDLANZINI TO NKONINGA WITH VERBENA TO BULLION BOULEVARD TURN RIGHT TO KRUGER RAND</li> <li>ROAD TO CBD RANK.</li> <li>RETURN WITH PASSENGERS AND BACK TO THE SAME DIRECTION.</li> </ul>					



Department: Transport **Province of KwaZulu-Natal** 

# GAZETTE

LGKZNG44-2016-OCT

**REGION: ALL** 

#### 12.6 ROUTE 2:

		<b>transport</b> Department: Transport Province of KwaZulu-Natal		GAZETTE LGKZNG44-2016- OCT REGION: ALL		
1)	Application N	umber: APP0081898	2)	Gazette Number: LGKZNG44-2016-OCT		
3)	Applicant: BU		-, 4)	Applicant Address:		
3)	ID NO. 621122		4)	BOX70904 RICHARDS BAY 3900		
5)	Existing Licen ID NO. NOT AI	<b>ce Holder:</b> NOT APPLICABLE PPLICABLE	6)	Existing Licence Holder Address: NOT APPLICABLE		
7)	Type of applic	ation: NEW OPERATING LICENCE	8)	<b>Operating Licence Number:</b> NOTAVAILABLE		
9)	Vehicle Type:	OTHER	10)	1 X 0 (SEATED)		
11)	Region: UTHU	NGULU				
12.1	MANDLAN	ZINI TO ALTON	wiтu	ITS ENTRANCE INTO THE TOWNSHIP AND ALL		
	THE ROAD EAST CEN	S IN THE TOWNSHIP, BACK INTO NKONIN TRAL ARTERIAL ALONG EAST CENTRAL /	NGA R ARTEI	COAD TO ITS ENTRANCE WHICH JUNCTION OF RIAI ACROSS INTO KRUGER RAND, BULLION UMINA ALEE AND RETURN ALONG THE SAME		
12.2	ROUTE 5 MANDANZINI TO BRACKENHAM, MANDANZINI TO BRACKENHAM, FROM NKONINGA ROAD TO ITS JUNCTION NORTH CENTRAL ARTERIAL, TURN RIJNT VIA DAVALLIA TO ALL SCHOOL VIA FIBRO SA TO NORTH CENTRAL ARTERIAL, TURN RIGHT TO AQUADENE SUBURB VIA AMMARNIA TO ALL SCHOOLS					
12.3	MANDANZI FROM MAN JUNCTION RAIL WITH EMPANGE	ROUTE 6 MANDANZINI TO ECO JUNCTION AND EMPANGENI FROM MANDLANZINI TO NKONINGA ROAD TO ITS JUNCTION WITH EAST CENTRAL ARTERIAL, TO ITS JUNCTION ON JOHN ROSS PARK TO ECO-JUNCTION PICK AND DROP. PROCEEDING TO EMPANGENI RAIL WITH TANNER ROAD TO JOHN ROSS HIGHWAY VIA MAXWELL STREET. PICK AND DROP TO EMPANGENI RANK. RETURN WITH PASSENGERS.				
12.4	ROUTE 4 MANDLANZINI TO MEERENSEE MANDLANZINI TO MEERENSEE - FROM NKONINGA ROAD WITH ITS NTRANCE INTO THE TOWNSHIP AND ALL THE ROADS IN TNE TOWNSHIP, BACK NKONI-NGA ROAD TO ITS JUNCTION WITH EAST CENTRAL ALONG EAST CENTRAL ARTERIAL TO ITS JUNCTION WITH NORT-H CENTRAL ARTERIAL ALONG NORTH CENTRAL ARTERIAL TO JOHN ROSS, ALONG JONN NOIS HIBBERT DRIVER INTO DAVIDSON LANE ALKANSTRAND AND RETURN ALONG THE SAME WAY.					
12.5	ROUTE 1: MANDLANZINI TO RICHARDS BAY FROM MANDLANZINI AGRI-CULTURAL VILLAGE TO NKONINGA ROAD VIA AIRPORT AND MPUZAHILL PROCEEDING TO NKONIIGA AND TURN LEFT TO EAST CENTRAL ARTERIAL AND TURN RIGHT TO PREMIUM PROMENADE TURN RIGHT TO KRUGER RAND ROAD TO CBD RANK. ALSO FROM MANDLANZINI TO NKONINGA WITH VERBENA TO BULLION BOULEVARD TURN RIGHT TO KRUGER RAND ROAD TO CBD RANK. RETURN WITH PASSENGERS AND BACK TO THE SAME DIRECTION.					



Department: Transport **Province of KwaZulu-Natal** 

GAZETTE

LGKZNG44-2016-OCT

**REGION: ALL** 

#### 12.6 ROUTE 2:

		<b>transport</b> Department: Transport <b>Province of KwaZulu-Natal</b>		GAZETTE LGKZNG44-2016- OCT REGION: ALL	
1)	Application N	umber: APP0081900	2)	Gazette Number: LGKZNG44-2016-OCT	
3)		KHOSOINI NES	-, 4)	Applicant Address:	
3)	ID NO. 621122		4)	BOX70904 RICHARDS BAY 3900	
5)	Existing Licer ID NO. NOT A	ICE Holder: NOT APPLICABLE PPLICABLE	6)	Existing Licence Holder Address: NOT APPLICABLE	
7)	Type of applic	ation: NEW OPERATING LICENCE	8)	Operating Licence Number: NOTAVAILABLE	
9)	Vehicle Type:	OTHER	10)	1 X 0 (SEATED)	
11)	Region: UTHU	INGULU			
12.1	MANDLAN	ZINI TO ALTON ZINI TO ALTON - FROM NKONINGA ROAD	WITH	ITS ENTRANCE INTO THE TOWNSHIP AND ALL	
	THE ROAD EAST CEN	S IN THE TOWNSHIP, BACK INTO NKONIN TRAL ARTERIAL ALONG EAST CENTRAL /	NGA R ARTEI	OAD TO ITS ENTRANCE WHICH JUNCTION OF RIAI ACROSS INTO KRUGER RAND,. BULLION UMINA ALEE AND RETURN ALONG THE SAME	
12.2	ROUTE 5 MANDANZINI TO BRACKENHAM, MANDANZINI TO BRACKENHAM, FROM NKONINGA ROAD TO ITS JUNCTION NORTH CENTRAL ARTERIAL, TURN RIJNT VIA DAVALLIA TO ALL SCHOOL VIA FIBRO SA TO NORTH CENTRAL ARTERIAL, TURN RIGHT TO AQUADENE SUBURB VIA AMMARNIA TO ALL SCHOOLS				
12.3	ROUTE 6 MANDANZINI TO ECO JUNCTION AND EMPANGENI FROM MANDLANZINI TO NKONINGA ROAD TO ITS JUNCTION WITH EAST CENTRAL ARTERIAL, TO ITS JUNCTION ON JOHN ROSS PARK TO ECO-JUNCTION PICK AND DROP. PROCEEDING TO EMPANGENI RAIL WITH TANNER ROAD TO JOHN ROSS HIGHWAY VIA MAXWELL STREET. PICK AND DROP TO EMPANGENI RANK. RETURN WITH PASSENGERS.				
12.4	ROUTE 4 MANDLANZINI TO MEERENSEE MANDLANZINI TO MEERENSEE - FROM NKONINGA ROAD WITH ITS NTRANCE INTO THE TOWNSHIP AND ALL THE ROADS IN TNE TOWNSHIP, BACK NKONI-NGA ROAD TO ITS JUNCTION WITH EAST CENTRAL ALONG EAST CENTRAL ARTERIAL TO ITS JUNCTION WITH NORT-H CENTRAL ARTERIAL ALONG NORTH CENTRAL ARTERIAL TO JOHN ROSS, ALONG JONN NOIS HIBBERT DRIVER INTO DAVIDSON LANE ALKANSTRAND AND RETURN ALONG THE SAME WAY.				
12.5	ROUTE 1: MANDLANZINI TO RICHARDS BAY FROM MANDLANZINI AGRI-CULTURAL VILLAGE TO NKONINGA ROAD VIA AIRPORT AND MPUZAHILL PROCEEDING TO NKONIIGA AND TURN LEFT TO EAST CENTRAL ARTERIAL AND TURN RIGHT TO PREMIUM PROMENADE TURN RIGHT TO KRUGER RAND ROAD TO CBD RANK. ALSO FROM MANDLANZINI TO NKONINGA WITH VERBENA TO BULLION BOULEVARD TURN RIGHT TO KRUGER RAND ROAD TO CBD RANK. RETURN WITH PASSENGERS AND BACK TO THE SAME DIRECTION.				



Department: Transport **Province of KwaZulu-Natal** 

GAZETTE

LGKZNG44-2016-OCT

**REGION: ALL** 

#### 12.6 ROUTE 2:

			transport Department: Transport Province of KwaZulu-Natal			GAZETTE LGKZNG44-2016- OCT REGION: ALL
1)	Ар	plication N	lumber: APP0082029	2)	Gazette Number: LG	KZNG44-2016-OCT
3)	ID As	plicant: JI NO. 63020 sociation: SOCIATIO	95419085 OSIZWENI UTRECHT B.TAXI	4)	Applicant Address: P.O BOX 50632 OSIZWENI 2952	
5)			nce Holder: NOT APPLICABLE APPLICABLE	6)	Existing Licence Hol NOT APPLICABLE	der Address:
7)	Ту	pe of appli	cation: NEW OPERATING LICENCE	8)	Operating Licence N	umber: LKNKZN0117138
9)	Ve	hicle Type	: MINIBUS TAXI	10)	1 X 9-16 (SEATED) +	0 (STANDING)
11)	Re	gion: AMA	JUBA			
12.1		Route 38 From New right into F	castle Taxi Rank, left Kirkland, right Allen Stre 618 to Nongoma Taxi Rank and return.	et, left	N11, right MR483, righ	t R34 left R33 onto R69
12.2			castle Taxi Rank, left Kirkland Street, right Alle pangeni and return.	en Stre	et, left N11, right MR48	3, right R34, to the Taxi
12.3			castle Taxi Rank left Kirkland right Allen Stree xi Rank and return.	t left N	11 right MR483 right R3	34 onto Nkande Road to
12.4		Route 35 From New in Paulpiet	castle Taxi Rank, left Kirkland right Allen left N ersburg and return	111 lef	: MR483 right R34 left F	33 right Dumbe Taxi Rank
12.5			castle Taxi Rank, left into Kirkland right Allen S and return.	Street	eft MR483 right R34 lef	t R33 left to R33 Vryheid
12.6			castle Taxi Rank, left Kirkland, right Allen Stre t to Umgeni Road Durban Taxi Rank and retur		nt N11, left N3, left into /	Alice Street left into Albert
12.7			castle Taxi Rank, left Kirkland, right Allen Stre tzburg Taxi Rank and return.	et, rigł	nt N11, left into N3 right	into Church Street to
12.8		Route 31 From Newcastle Taxi Rank, left Kirkland right Allen Street right N11 left R621 left R68 to Dundee Taxi Rank and return				to Dundee Taxi Rank and
12.9		Route 40 From Utrecht Taxi Rank into R34, into MR483, into N11, into Allen Street,right into Voortrekker Street to Terminas Street Taxi Rank in Newcastle.				
12.1	0	Route 24 From Osiz	weni Taxi Rank, right into MR483, left R34, rig	ht to L	Itrecht Taxi Rank and re	eturn
12.1	Route 21 From Memezani Store, Johnstone Farm, turn right into MR483, turn right into Albert Wessels Street, right into Hardwick Street, left into Harding Street, right into Allen Street, left into Kirkland Street, right into Voortrekker Street, right into Terminus Street Taxi Rank Newcastle and return					
12.1	2	Route 15 From Osiz	weni Top Rank P209 Road to Kwa-Mdakane T	axi R	ank and return	
12.1	3	Route 23 From Osizweni Township all units to Madadeni Township all Sections and return				

			transport		GAZETTE	
2			Department: Transport		LGKZNG44-2016- OCT	
	STREET, ST	a contraction	Province of KwaZulu-Natal		REGION: ALL	
1)	Ар	plication N	lumber: APP0082031	2)	Gazette Number: LGKZNG44-2016-OCT	
3)	ID	NO. 60051	HEKHELIHLE BONGINKOSI VIVIAN MK 95341089 MSAHWENI TAXI OWNERS ASSOCIA1	,	Applicant Address: 71 PARDY ROAD ISIPINGO HILLS ISIPINGO KWA-ZULU NATAL 4133	
5)	5) Existing Licence Holder: NOT APPLICABLE ID NO. NOT APPLICABLE				Existing Licence Holder Address: NOT APPLICABLE	
7)	Ту	pe of appli	cation: NEW OPERATING LICENCE	8)	Operating Licence Number: LKNKZN0119430	
9)	Ve	hicle Type	: MINIBUS	10)	1 X 15 (SEATED) + 0 (STANDING)	
11)	Re	gion: NING	GIZMU 1			
12.1		FROM CO C AND PH LEFT R603	ASE 1-5 ALL ALONG APPROVED EXIS	STING UNN	ROUTE R603 IN TOWNSHIP SECTION A, B AND IAMED ROAD WITHIN ILLOVU TOWNSHIP AND T P242 WOODHOUSE TO ITS JUNCTION WITH	
12.2			ISSION RESERVE ON D1058, TO THO		ERVE BANK, ALONG ROAD D1058 EKUZAMENI DHOUSE, TO ITS JUNCTION WITH ROAD P197	
12.3		FROM OLI	YISWENI : D DIPPING TANK ADAMS MISSION ON N WITH ROAD P242, LEFT P242 TO ITS		D995 OR R603 ALONG THESE ROUTES TO ITS N WITH P197 –1.	
12.4	4. FAKAZI SCHOOL: FROM RANK AT FAKAZI SCHOOL ON D1060 TO ITS JUNCTION WITH LEFT R614, RIGHT P242 WITH ITS JUNCTION TO P197-1.					
12.5		MKHAZEN	ZENI RIVER BRIDGE: II RIVER BRIDGE ADAMS MISSION ALC 1T P242 WOODHOUSE, TO ITS JUNCT		JNNAMED ROAD TO ITS JUNCTION WITH ROAD ROAD P197-1.	
12.6					AD TO ITS JUNCTION WITH D995 TO ITS JUNCTION WITH ROAD P197-1.	

X	transport         Department:         Transport         Province of KwaZulu-Natal	GAZETTE LGKZNG44-2016- OCT REGION: ALL
12.7	7. DURBAN: 7.1. FIRST ALTERNATE :	
	PROCEED FURTHER ON P242 BECOMING M37, OLD MAI N ROAD ALSO KN TO ITS JUNCTION WITH N2, THEN LEFT N2.	IOW AS MOSS KOLNIK ROAD
	7.2. THE ALTERNATIVE TO N2:	
	MOSS KOLNICK DRIVE M37, ACROSS N2 INTO KINGSWAY ROAD, LEFT KII PASS KINGSWAY HOSPITAL, LEFT HEATHER ROAD INTO HUDD ROAD, LEI BOTH FIRST AND SECOND ALTERNATIVE INTO DURBAN.	
	7.3. N2 LEFT M4, LEFT MOORE ROAD, RIGHT GALE STREET, RIGHT BERE, RIGHT BROAD STREET, RIGHT SMITH STREET, RIGHT RUSSEL STREET, L RANK 119 IN ALEXANDRA STREET AND RETURN FROM ALEXANDRA STRE STREET INTO ON – RAMP M4 ALONG THE SAME ROADS TO BOTH IT ALTE DIRECTION.	EFT ALEXANDRA STREET TO EETRANK ACROSS SMITH
12.8	8. ISIPINGO :	
	LEFT INTO P197 ALSO KNOW AS OLD MAIN ROAD BECOMING M35, LEFT P ROAD, ISIPINGO RANK AND RETURN ALONG THE SAME ROUTE IN THE OF	
12.9	9. PROSPECTON 9.1. FIRST ALTERNATIVE:	
	B31 VIA KINGSWAY, P242 BECOMING M37 OR OSS KOLNICK DRIVE ACROS KINGSWAY ROAD, LEFT KINGSWAY ROAD BECOMING PROSPECTON ROA JOYNER ROAD, RIGHT JOYNER ROAD TO ITS JUNCTION WITH THE AVENU EAST ACROSS R102 OR PROSPECTON ROAD, INTO BALTEX ROAD, INTO PROSPECTON ROAD AND RETURN TO JOYNER ROAD, RIGHT N2 SOUTH ( BACK TO BALTEX ROAD, INTO THE AVENUE EAST RIGHT INTO PROSPECT JOYNER ROAD LEFT ON – RAMP N2 SOUTH AND RETURN ALONG THE N2.	AD TO ITS JUNCTION WITH JE EAST, ALONG AVENUE THE AVENUE EAST RIGHT ON – RAMP. ALTERNATIVE TON ROAD SOUTH BECOMING
	9.2. SECOND ALTERNATIVE:	
	P242 BECOMING M37 OLD MAIN ROAD OR MOSS KOLNICK DRIVE, LEFT N NORTH TO ITS JUNCTION WITH JOYNER ROAD OFF – RAMP PROSPECTO THE AVENUE EAST EITHER THROUGH PROSPECTON ROAD AND RETURN BALTEX ROAD, LEFT JEFFELS ROAD, JOYNER ROAD LEFT TO ON – RAMP ALONG THE SAME ROUTE .	N, RIGHT JOYNER ROAD, LEFT I TO JOYNER ROAD OR RIGHT
12.10	10. MSAHWENI TO AMANZIMTOTI 10.1. FROM MSAHWENI TO AMANZIMTOTI: FIRST ALTERNATIVE:	
	P242 INTO M37 RIGHT INTO KINGSWAY TO RANK OPPOSITE RAILWAY STA KINGSWAY RIGHT NDONGENI DRIVE, LEFT RIVERSIDE ROAD, RIGHT ISUN ROAD LEFT TO KINGSWAY AND RETURN ALONG THE SAME ROUTE.	
	10.2. SECOND ALTERNATIVE:	
	P242 INTO BLAZEWAY, RIGHT UMDONI ROAD, LEFT LEWIS DRIVE, LEFT N ROAD, RIGHT KINGSWAY AND RANK AT STATION AND RETURN ON THE S	
	RESTRICTION: AL L ROUTE IN B ARE RESTRICTED FROM PICKING BEYOU P242 AND P197-1 FROM ANY ROUTE IN A TO THEIR DESTINATION AND ON DESTINY UNTIL JUNCTION ARE REACHED NO PASSENGERS TO BE SET D	NRETURN TRIPS TO THEIR

		S	transport Department: Transport Province of KwaZulu-Natal			GAZETTE LGKZNG44-2016- OCT REGION: ALL
1)	Applica	tion	Number: APP0082054	2)	Gazette Number: LG	KZNG44-2016-OCT
3)	ID NO. 8	402	M NGCAMU 195721089 : STANGER TAXI OWNERS ASSOCI	<b>4)</b> ATION	Applicant Address: P O BOX 4555 KWADUKUZA 4450	
5)			ence Holder: NOT APPLICABLE APPLICABLE	6)	Existing Licence Hol NOT APPLICABLE	der Address:
7)	Type of	app	lication: NEW OPERATING LICENCE	≣ 8)	Operating Licence N	umber: NOTAVAILABLE
9)	Vehicle	Тур	e: MINIBUS	10)	1 X 15 (SEATED) + 0	(STANDING)
11)	Region:	ILEI	MBE			
12.1	Balco and o	omb Irop	Stanger to DarnalFrom Stanger taxi rar Street, turn right into Gledowmill Road passengers) proceed and turn right, cr rs at the corner of Nallah and Samard	l, turn left into F ross a bridge to	R102 turn left into D 159 wards Hullet Sugarmill	cross railway bridge (pick
12.2	2 Route 2.Stanger to MandeniFrom Stanger taxi rank at the corner of Cato and Balcomb Street, turn left into Balcomb Street, turn right into Gledowmill Road, turn left to join R102 proceed passing Newgeudeland, Darnal, Zinkwazi, Fort Pearson Tugela, turn left to join D 258 proceed and turn right into P459 proceed and turn left at the set of robots, proceed and turn left into Mandeni taxi rank, drop off passengers and pick up passengers to Stanger taxi rank using the same route.					
12.3	right Luthu proce beco	into I Ili St eed p mes	Stanger to PietermaritzburgFrom Stang Balcomb Street, turn left into Cato Str reet, join R74, pass Maphumulo, pass bassing Seven Oak, pass New Hanove Dr Chota Motala Road becoming Chu ngers to Stanger taxi rank using the sa	eet, turn right ir s Kranskop and er proceed with Irch Street turn	nto Mahtma Ghandi Stre I proceed with R74 proc R33 and turn left to Bha	eet which becomes Albert eed and turn left into R33 ambatha Road which
12.4						
12.5	5 Route 5. Stanger to Ballito BayFrom Stanger taxi rank at the corner of Cato and Balcomb Street, turn left into Balcomb Street, turn right into Gledowmill Road, turn right into R102 pass Ntshawini, Mellville, Groutville start picking up and dropping off at Etete proceed to Shakaskraal railway station (pick and drop) proceed and turn left into Salt Rock Road cross N2 Freeway proceed pass Sizani school, pass Shell garage, pass Salt Rock Hotel ,join Dolphin Crescent Road ,join Ocean Drive, join Dolphin Crescent proceed and turn right into Each Boulevard Road proceed and turn into taxi stop next to Spar (drop off and pick up passengers), Return using Compensation Beach Road , turn left to join Hawkins Road, left into Ballito Drive pass Caltex garage proceed to a traffic circle and turn left into Ballito business park (drop off and pick up passengers) Return to Stanger taxi rank using Ballito Drive turn left to join N2 proceed turn left to join Salt Rock Road, turn right to join R102 pass Umhlali police station, pass Stanger police station join Albert Luthuli Street , turn right into Balcomb Street and turn left into Stanger taxi rank (drop off and pick up passengers).					
12.6						



Department: Transport **Province of KwaZulu-Natal** 



OCT REGION: ALL

	REGION: ALL
12.7	Route 5.Stanger to Ballito BayFrom Stanger taxi rank at the corner of Cato and Balcomb Street, turn left into Balcomb Street , turn right into Gledowmill Road, turn right into R102 pass Ntshawini, Mellville, Groutville start picking up and dropping off at Etete proceed to Shakaskraal railway station ( pick and drop) proceed and turn left into Salt Rock Road cross N2 Freeway proceed pass Sizani school, pass Shell garage, pass Salt Rock Hotel ,join Dolphin Crescent Road ,join Ocean Drive, join Dolphin Crescent proceed and turn right into Compensation Beach Boulevard Road proceed and turn into taxi stop next to Spar (drop off and pick up passengers), Return using Compensation Beach Road , turn left to join Hawkins Road, left into Ballito Drive pass Caltex garage proceed to a traffic circle and turn left into Ballito business park ( drop off and pick up passengers) Return to Stanger taxi rank using Ballito Drive turn left to join N2 proceed turn left to join Salt Rock Road, turn right to join R102 pass Umhlali police station, pass Stanger police station join Albert Luthuli Street , turn right into Balcomb Street and turn left into Stanger taxi rank ( drop off and pick up passengers).
12.8	FROM STANGER TAXI RANK TURN LEFT INTO BALCOMB STREET, RIGHT INTO GLEDOW MILL ROAD TURN LEFT INTO R102 TURN RIGHT INTO R74 PROCEED TO BLYTHEDALE BEACH TO DROP OFF AND PICK UP PASSENGERS AND RETURN TO STANGER TAXI RANK ON THE SAMEROUTE.
12.9	FROM STANGER TAXI RANK TURN RIGHT INTO GLEDOW MILL ROAD, TURN RIGHT INTO R102 PROCEED ALONG R102 TURN LEFT AND PASS GROUTVILLE CLINIC PASS ALDENVILLE PRIMARY SCHOOL PASS THE CHARLOTEDALE RAILWAY STATION AT TURN LEFT TO CHARLOTEDALE INFORMAL SETTELMENT, PICK UP AND DROP PASSENGERS AND RETURN TO STANGER TAXI RANK ON THE SAME ROUTE.
12.10	FROM STANGER TAXI RANK RIGHT TO BALCOMB STREET LEFT TO CHIEF ALBERT STREET PROCEED PASSING STANGER POLICE STATION TURN RIGHT TO R102 PASSING CRANBROOK ROAD PROCEED ALONG CRANBOOK ROAD AND PASS ZILUNGISELE PRIOMARY SCHOOL AND MGIGIMBE PRIMARY SCHOOL BOTH ON THE LEFT AND AT CRANBROOK PICK AND DROP PASSENGERS AND RETURN TO STANGER TAXI RANK ON THE SAME ROUTE.
12.11	FROM STANGER TAXI RANK RIGHT INTO BALCOMB STREET LEFT INTO GLEDOMILL ROAD TURN RIGHT INTO KING SHAKA ROAD PROCEED ALONG DOESBURGH ROAD TURN LEFT TO P10 PASS SHAKAMBULA PASS EMPUMELELO CLINIC LEFT INTO DORINGKOP DROP AND PICK UP PASSENGERS AND RETURN ON TO STANGER TAXI RANK ON THE SAME ROUTE.
12.12	FROM STANGER TAXI RANK RIGHT BALCOMBE STREET TURN LEFT TO CHIEF ALBERT LUTHULI STREET PROCEED PASSING STANGER POLICE STATION TURN RIGHT TO R102 PROCEED ALONG R102TURN RIGHT ON COMPENSATION ROAD PROCEED TO DRIEFONTEIN TAXI RANK DROP AND PICK UP PASSENGERS AND RETURN TO STANGER TAXI RANK ON THE SAME ROUTE.
12.13	FROM STANGER TAXI RANK TURN LEFT TO BALCOMB STREET TURN RIGHT TO GLEDOW MILL TURN LEFT TO R102 NORTH, PROCEED STRAIGHT UNTIL TURN LEFT TO R34 TURN RIGHT TO UNNAMED ROAD AFTER MAXWELL TURN RIGHT TO COMMERCIAL ROAD AND TURN RIGHT INTO EMPANGENI B RANK. DROP OF AND PICK UP PASSENGERS AND RETURN TO STANGER TAXI RANK ON THE SAME ROUTE
12.14	FROM STANGER TAXI RANK TURN LEFT TO BALCOMB TURN RIGHT TO GLEDOW MILL ROAD, LEFT TO R102 TURN RIGHT TO JOIN R74 PROCEED STRAIGHT UNTIL YOU JOIN N2 SOUTH FREEWAY PROCEED AND TURN TO THE FIRST LEFT TURN OFF TURN RIGHT TO D226 AND CROSS OVER N2 FREEWAY, TURN TO THE FIRST RIGHT PALM LAND PASSING B&B TO ETHEMBENI TWO DROP OFF AND PICK UP PASSENGERS AND RETURN TO STANGER TAXI RANK ON THE SAME ROUTE
12.15	FROM STANGER TAXI RANK TURN LEFT TO BALCOMB STREET TURN RIGHT INTO GLEDOW MILL ROAD CROSS R102 THEN PROCEED ALONG GLEDOW MILL ROAD PASSING GLEDOW SUGAR MILL DROP OFF PASSENGERS TO GLEDOW MINI MARKET AND DROP OFF AND PICK UP PASSENGERS PROCEED TO GLEDOW MILL MINI MARKET AND DROP OFF AND PICK UP PASSENGERS AND RETURN TO STANGER TAXI RANK IN THE SAME ROUTE.
12.16	FROM STANGER TAXI RANK TURN LEFT INTO BELCOMB STREET TURN LEFT INTO GLEDOW MILL ROUTE, RIGHT INTO KING SHAKA STREET LEFT INTO R74, PROCEED AND TURN LEFT INTO DURBAN STREET INTO GREYTOWN TAXI RANK DROP OFF AND PICK UP PASSENGERS RETURN TO STANGER TAXI RANK ON THE SAME ROUTE.
12.17	FROM STANGER TAXI RANK TURN INTO BALCOMB STREET TURN LEFT INTO CHIEF ALBERT STREET PASSING STANGER POLICE STATIONTURN RIGHT TO JOIN R102 PASSING NONHLEVU HIGH SCHOOL AT GROUTVILLE DROP OFF AND PICK UP PASSENGER AND TURN RIGHT TO D393 AT GROUTVILLE DROP OFF AND PICK UP PASSENGERS AND RETURN TO STANGER TAXI RANK ON THE SAME ROUTE
12.18	FROM STANGER TAXI RANK TURN RIGHT TO BALCOMB STREET AND LEFT TO ALBERT LUTHULI STREET JOIN R102 PROCEED AND TURN RIGHT TO NOKUKHANYA LUTHULI STREET PASS LUTHULI MUSEUM TURN LEFT AT THE T JUNCTION PASS THE GRAVE YARD AT MELANDA TO DROP OF AND PICK UP PASSENGERS AND RETURN TO STANGER TAXI RANK ON THE SAME ROUTE.

	<b>transport</b> Department: Transport	GAZETTE LGKZNG44-2016- OCT
A SUM	Province of KwaZulu-Natal	REGION: ALL
12.19	FROM STANGER TAXI RANK RIGHT INTO BALCOMB ST INTO KING SHAKA PROCEED INTO DOESBURG ROAD, PICK UP PASSENGERS AND RETURN TO STANGER TA	LEFT INTO LINDELANI ROAD DROP OFF AND
12.20	FROM STANGER TAXI RANK LEFT ONTO BALCOMB STI LEFT INTO R102 RIGHT INTO R74 PROCEED TO JOIN N PLAZA, PROCEED UNTIL TURN RIGHT TO JOIN TO JOIN RIGHT INTO MTUBATUBA TAXI RANK, DROP OFF AND F THE SAME ROUTE.	2 NORTH FREEWAY PASS MTHUNZINI TOLL I R618 TURN LEFT TO INYATHI ROAD AND TURN
12.21	FROM STANGER TAXI RANK LEFT BALCOMB STREET, RIGHT TO R102 TURN RIGHT INTO NEW GEELERLAND RETURN TO STANGER TYAXI RANK ON THE SAME ROU	AND DROP OFF AND PICK UP PASSENGERS AND
12.22	FROM STANGER TAXI RANK TURN INTO BALCOMB STF PASSING STANGER POLICE STATION TURN INTO R102 TO NKOBONGO TOWNSHIP DROP OFF AND PICK UP P, RANK ON THE SAME ROUTE.	TURN RIGHT INTO CEMETERY ROAD PROCEED
12.23	FROM STANGER TAXI RANK TURN RIGHT TO BALCOM STREET PROCEED STANGER PASSING POLICE STATIC CROSSING AND TURN RIGHT INTO NTSHAWINI AREA T AND PICK PASSENGERS AND RETURN TO STANGER T	ON JOIN R102 TURN RIGHT AT GLEDOW HEN LEFT AT MAGANGA COTTAGE TO DROP
12.24	FROM STANGER TAXI RANK TURN INTO BALCOMB STF LEFT INTO R102 TURN LEFT TO DARNALL ROAD TURN NYATHIKAZI DROP OFF AND PICK UP PASSENGER AND SAME ROUTE	LEFT AND PROCEED NYATHIKAZI PROCEED TO
12.25	FROM STANGER TAXI RANK LEFT TO BALCOMB STREE RIGHT TO KING SHAKA ROAD PROCEED ALONG DOES AND DROP OFF PASSENGERS AND RETURN TO STAN	BURG ROAD TURN LEFT TO SANSOSI PICK UP
12.26	FROM STANGER TAXI RANK TURN INTO BALCOMB ST PASSING STANGER POLICE STATION TURN INTO R102 SCHOOL ROAD PROCEED TO NKOBONGO TOWNSHIP RETURN TO STANGER TAXI RANK ON THE SAME ROUT	INTO SHAKASKRAAL CBD TURN RIGHT INTO DROP OFF AND PICK UP PASSENGER AND
12.27	FROM STANGER TAXI RANK TURN LEFT TO BALCOMB TURN RIGHT INTO KING SHAKA, TURN LEFT INTO MAH STREET ALONG SHAKAVILLE, DROP OFF PASSENGER INTO SHAKAVILLE STREET LEFT TO SCHOOL STREET NOBAMBA RIGHT TO MFECANE AND DROP OFF AND P STANGER TAXI RANK ON THE SAME ROUTE.	ATMA GANDI ROAD TURN RIGHT INTO CATO AND PICK UP TURN LEFT TO BAUHINIA RIGHT LEFT TO MDIMA RIGHT TO MAFAVUKE, RIGHT TO
12.28	FROM STANGER TAXI RANK TURN LEFT TO BALCOMB PROCEED AND TURN RIGHT TO JOIN R102 ALONG R10 CROSSOVER N2 FREEWAY INTO SHEFIELD BEACH RO OFF PASSENGERS PASSING CBD TO BP GARAGE TO S PASSENGERS AND RETURN TO STANGER TAXI RANK	2 TURN LEFT SALT ROCK ROAD AND AD PROCEED SHEFIELD BEACH ROAD DROP SHEFIELD BEACH DROP OFF AND PICK UP
12.29	FROM STANGER TAXI RANK TURN INTO BALCOMB ST PASSING STANGER POLICE STATION TURN INTO R102 SCHOOL TURN LEFT PROCEED TO SHOMBELA TOWNS RETURN TO STANGER TAXI RANK ON THE SAME ROU	2 TURN RIGHT TO ZIHLABATHINI PASSING LLOYD HIP DROP OFF AND PICK UP PASSENGER AND
12.30	FROM STANGER TAXI RANK TURN LEFT INTO BALCOM ROAD TURN LEFT INTO R102 PROCEED TURN LEFT BE HLOMENDLINI TOWNSHIP DROP OF AND PICK UP PASS ON THE SAME ROUTE.	WOOD ROAD PASS BP GARAGE PROCEED
12.31	FROM STANGER TAXI RANK TURN INTO BALCOMB ST PROCEED PASSING STANGER POLICE STATION TURN TOWNSHIP DROP OFF AND PICK UP PASSENGER AND ROUTE.	RIGHT R102 PROCEED TUR4 RIGHT TETE
12.32	FROM STANGER TAXI RANK TURN LEFT TO BALCOMB BEFORE PASSING GROUTVILLE HIGH SCHOOL THEN IN DROP OFF AND PICK UP PASSENGERS and RETURN TO	NTO D226 AT THEMBENI ONE (MJOSTY STOP) TO



Department: Transport **Province of KwaZulu-Natal** 



OCT REGION: ALL

12.33 FROM STANGER TAXI RANK LEFT INTO BALCOMB STREET TURN LEFT INTO CHIEF ALBERT LUTHULI STREET PROCEED PASSING STANGER POLICE STATION TURN RIGHT TO JOIN R102 TURN LEFT TINLEY MANOR ROAD PASS UNDERNEATH THE BRIDGE PROCEED STRAIGHT TO TINLEY MANOR PICK UP AND DROP OFF AND PICK UP PASSENGERS AND RETURN TO STANGER TAXI RANK ON THE SAME ROUTE.

			<b>transport</b> Department: Transport <b>Province of KwaZulu-Nat</b>	al			GAZETTE LGKZNG44-2016- OCT REGION: ALL
1)	Applica	tion	Number: APP0082057		2)	Gazette Number: LGP	KZNG44-2016-OCT
3)	ID NO. 8	3402	M NGCAMU 195721089 : STANGER TAXI OWNERS	ASSOCIATION	4)	Applicant Address: P O BOX 4555 KWADUKUZA 4450	
5)			e <b>nce Holder</b> : NOT APPLICA APPLICABLE	BLE	6)	Existing Licence Hole NOT APPLICABLE	der Address:
7)	Type of	app	ication: NEW OPERATING	LICENCE	8)	Operating Licence N	umber: NOTAVAILABLE
9)	Vehicle	Тур	e: MINIBUS		10)	1 X 15 (SEATED) + 0	(STANDING)
11)	Region	ILE	MBE				
12.1	Balc and	omb drop	itanger to DarnalFrom Stang Street, turn right into Gledow passengers) proceed and tur rs at the corner of Nallah and	mill Road, turn left n right, cross a bri	into R idge to	102 turn left into D 159 wards Hullet Sugarmill o	cross railway bridge (pick
12.2	Balc Zink set c	omb wazi, f rob	tanger to MandeniFrom Star Street, turn right into Gledow Fort Pearson Tugela, turn le ots, proceed and turn left into using the same route.	mill Road, turn left ft to join D 258 pro	to joir	n R102 proceed passing and turn right into P459	Newgeudeland, Darnal, proceed and turn left at the
12.3	right Luth proc becc	Route 3.Stanger to PietermaritzburgFrom Stanger taxi rank right at the corner of Cato and Balcomb Street, turn right into Balcomb Street, turn left into Cato Street, turn right into Mahtma Ghandi Street which becomes Albert Luthuli Street, join R74, pass Maphumulo, pass Kranskop and proceed with R74 proceed and turn left into R33 proceed passing Seven Oak, pass New Hanover proceed with R33 and turn left to Bhambatha Road which becomes Dr Chota Motala Road becoming Church Street turn left to Pietermaritzburg taxi rank (drop off and pick up passengers to Stanger taxi rank using the same route.)			et which becomes Albert eed and turn left into R33 imbatha Road which		
12.4	Balc into pass Oph	Route 4.Stanger to ManguziFrom Stanger taxi rank at the corner of Cato Street and Balcomb Street, turn left into Balcomb Street, turn right into Gledowmill Road, turn left into R102 passing Mandini ,Gingindlovu and turn left into R66, turn right into R102 to Mthunzini, pass Mtunzini , pass Empangeni using R102 join N2 to Mtubatuba pass Hluhluwe, pass Mkhuze, turn right into P522/1 pass Jozini proceed and turn right into P55/2 proceed to Ophondweni and drop off passengers proceed and join R22, proceed until Manguzi then turn right into Manguzi taxi rank(Drop off and pick up passengers and back to Stanger taxi rank )					
12.5	Route 5.Stanger to Ballito BayFrom Stanger taxi rank at the corner of Cato and Balcomb Street, turn left into Balcomb Street, turn right into Gledowmill Road, turn right into R102 pass Ntshawini, Mellville, Groutville start picking up and dropping off at Etete proceed to Shakaskraal railway station (pick and drop) proceed and turn left into Salt Rock Road cross N2 Freeway proceed pass Sizani school, pass Shell garage, pass Salt Rock Hotel ,join Dolphin Crescent Road ,join Ocean Drive, join Dolphin Crescent proceed and turn right into Compensation Beach Boulevard Road proceed and turn left to join Hawkins Road, left into Ballito Drive pass Caltex garage proceed to a traffic circle and turn left to join N2 proceed turn left to join Salt Rock Road, turn right to join R102 pass Umhlali police station, pass Stanger police station join Albert Luthuli Street , turn right into Balcomb Street and turn left into Stanger taxi rank ( drop off and pick up passengers).						
12.6	RIGI PAS LEF	HT IN SEN( T TO	ANGER TAXI RANK TURN TO KING SHAKA STREET GERS PASS KWANYONGO GLENDALE ROAD PASSIN PICK UP AT RETURN TO S	FURN LEFT INTO SPAZA SHOP AT G NYASENI STOI	R74 F MAD RE TO	ASS STANGER KEARS UNDUBE AND DROP C EMKHAMBINI STOP A	Seney, drop off of passengers turn t madundube, drop



Department: Transport **Province of KwaZulu-Natal** 



OCT REGION: ALL

	REGION: ALL
12.7	Route 5.Stanger to Ballito BayFrom Stanger taxi rank at the corner of Cato and Balcomb Street, turn left into Balcomb Street , turn right into Gledowmill Road, turn right into R102 pass Ntshawini, Mellville, Groutville start picking up and dropping off at Etete proceed to Shakaskraal railway station ( pick and drop) proceed and turn left into Salt Rock Road cross N2 Freeway proceed pass Sizani school, pass Shell garage, pass Salt Rock Hotel ,join Dolphin Crescent Road ,join Ocean Drive, join Dolphin Crescent proceed and turn right into Compensation Beach Boulevard Road proceed and turn into taxi stop next to Spar (drop off and pick up passengers), Return using Compensation Beach Road , turn left to join Hawkins Road, left into Ballito Drive pass Caltex garage proceed to a traffic circle and turn left into Ballito business park ( drop off and pick up passengers) Return to Stanger taxi rank using Ballito Drive turn left to join N2 proceed turn left to join Salt Rock Road, turn right to join R102 pass Umhlali police station, pass Stanger police station join Albert Luthuli Street , turn right into Balcomb Street and turn left into Stanger taxi rank ( drop off and pick up passengers).
12.8	FROM STANGER TAXI RANK TURN LEFT INTO BALCOMB STREET, RIGHT INTO GLEDOW MILL ROAD TURN LEFT INTO R102 TURN RIGHT INTO R74 PROCEED TO BLYTHEDALE BEACH TO DROP OFF AND PICK UP PASSENGERS AND RETURN TO STANGER TAXI RANK ON THE SAMEROUTE.
12.9	FROM STANGER TAXI RANK TURN RIGHT INTO GLEDOW MILL ROAD, TURN RIGHT INTO R102 PROCEED ALONG R102 TURN LEFT AND PASS GROUTVILLE CLINIC PASS ALDENVILLE PRIMARY SCHOOL PASS THE CHARLOTEDALE RAILWAY STATION AT TURN LEFT TO CHARLOTEDALE INFORMAL SETTELMENT, PICK UP AND DROP PASSENGERS AND RETURN TO STANGER TAXI RANK ON THE SAME ROUTE.
12.10	FROM STANGER TAXI RANK RIGHT TO BALCOMB STREET LEFT TO CHIEF ALBERT STREET PROCEED PASSING STANGER POLICE STATION TURN RIGHT TO R102 PASSING CRANBROOK ROAD PROCEED ALONG CRANBOOK ROAD AND PASS ZILUNGISELE PRIOMARY SCHOOL AND MGIGIMBE PRIMARY SCHOOL BOTH ON THE LEFT AND AT CRANBROOK PICK AND DROP PASSENGERS AND RETURN TO STANGER TAXI RANK ON THE SAME ROUTE.
12.11	FROM STANGER TAXI RANK RIGHT INTO BALCOMB STREET LEFT INTO GLEDOMILL ROAD TURN RIGHT INTO KING SHAKA ROAD PROCEED ALONG DOESBURGH ROAD TURN LEFT TO P10 PASS SHAKAMBULA PASS EMPUMELELO CLINIC LEFT INTO DORINGKOP DROP AND PICK UP PASSENGERS AND RETURN ON TO STANGER TAXI RANK ON THE SAME ROUTE.
12.12	FROM STANGER TAXI RANK RIGHT BALCOMBE STREET TURN LEFT TO CHIEF ALBERT LUTHULI STREET PROCEED PASSING STANGER POLICE STATION TURN RIGHT TO R102 PROCEED ALONG R102TURN RIGHT ON COMPENSATION ROAD PROCEED TO DRIEFONTEIN TAXI RANK DROP AND PICK UP PASSENGERS AND RETURN TO STANGER TAXI RANK ON THE SAME ROUTE.
12.13	FROM STANGER TAXI RANK TURN LEFT TO BALCOMB STREET TURN RIGHT TO GLEDOW MILL TURN LEFT TO R102 NORTH, PROCEED STRAIGHT UNTIL TURN LEFT TO R34 TURN RIGHT TO UNNAMED ROAD AFTER MAXWELL TURN RIGHT TO COMMERCIAL ROAD AND TURN RIGHT INTO EMPANGENI B RANK. DROP OF AND PICK UP PASSENGERS AND RETURN TO STANGER TAXI RANK ON THE SAME ROUTE
12.14	FROM STANGER TAXI RANK TURN LEFT TO BALCOMB TURN RIGHT TO GLEDOW MILL ROAD, LEFT TO R102 TURN RIGHT TO JOIN R74 PROCEED STRAIGHT UNTIL YOU JOIN N2 SOUTH FREEWAY PROCEED AND TURN TO THE FIRST LEFT TURN OFF TURN RIGHT TO D226 AND CROSS OVER N2 FREEWAY, TURN TO THE FIRST RIGHT PALM LAND PASSING B&B TO ETHEMBENI TWO DROP OFF AND PICK UP PASSENGERS AND RETURN TO STANGER TAXI RANK ON THE SAME ROUTE
12.15	FROM STANGER TAXI RANK TURN LEFT TO BALCOMB STREET TURN RIGHT INTO GLEDOW MILL ROAD CROSS R102 THEN PROCEED ALONG GLEDOW MILL ROAD PASSING GLEDOW SUGAR MILL DROP OFF PASSENGERS TO GLEDOW MINI MARKET AND DROP OFF AND PICK UP PASSENGERS PROCEED TO GLEDOW MILL MINI MARKET AND DROP OFF AND PICK UP PASSENGERS AND RETURN TO STANGER TAXI RANK IN THE SAME ROUTE.
12.16	FROM STANGER TAXI RANK TURN LEFT INTO BELCOMB STREET TURN LEFT INTO GLEDOW MILL ROUTE, RIGHT INTO KING SHAKA STREET LEFT INTO R74, PROCEED AND TURN LEFT INTO DURBAN STREET INTO GREYTOWN TAXI RANK DROP OFF AND PICK UP PASSENGERS RETURN TO STANGER TAXI RANK ON THE SAME ROUTE.
12.17	FROM STANGER TAXI RANK TURN INTO BALCOMB STREET TURN LEFT INTO CHIEF ALBERT STREET PASSING STANGER POLICE STATIONTURN RIGHT TO JOIN R102 PASSING NONHLEVU HIGH SCHOOL AT GROUTVILLE DROP OFF AND PICK UP PASSENGER AND TURN RIGHT TO D393 AT GROUTVILLE DROP OFF AND PICK UP PASSENGERS AND RETURN TO STANGER TAXI RANK ON THE SAME ROUTE
12.18	FROM STANGER TAXI RANK TURN RIGHT TO BALCOMB STREET AND LEFT TO ALBERT LUTHULI STREET JOIN R102 PROCEED AND TURN RIGHT TO NOKUKHANYA LUTHULI STREET PASS LUTHULI MUSEUM TURN LEFT AT THE T JUNCTION PASS THE GRAVE YARD AT MELANDA TO DROP OF AND PICK UP PASSENGERS AND RETURN TO STANGER TAXI RANK ON THE SAME ROUTE.

# **CONTINUES ON PAGE 258 - PART 3**

This gazette is also available free online at www.gpwonline.co.za



KwaZulu-Natal Province KwaZulu-Natal Provinsie

ISIFUNDAZWE SAKWAZULU-NATALI

## Provincial Gazette • Provinsiale Koerant • Igazethi Yesifundazwe


(Registered at the post office as a newspaper) • (As 'n nuusblad by die poskantoor geregistreer) (Irejistiwee njengephephandaba eposihhovisi)

#### PIETERMARITZBURG

Vol. 10

10 NOVEMBER 2016 10 NOVEMBER 2016 10 KULWEZI 2016 No. 1753

Part 3 of 4



	e pup	
	bepartment:	GAZETTE LGKZNG44-2016-
	Transport Province of KwaZulu-Natal	OCT REGION: ALL
12.19	FROM STANGER TAXI RANK RIGHT INTO BALCOMB STREE INTO KING SHAKA PROCEED INTO DOESBURG ROAD, LEF PICK UP PASSENGERS AND RETURN TO STANGER TAXI R	T LEFT INTO GLEDMILL ROAD, TURN RIGHT T INTO LINDELANI ROAD DROP OFF AND
12.20	FROM STANGER TAXI RANK LEFT ONTO BALCOMB STREE LEFT INTO R102 RIGHT INTO R74 PROCEED TO JOIN N2 NO PLAZA, PROCEED UNTIL TURN RIGHT TO JOIN TO JOIN R6 RIGHT INTO MTUBATUBA TAXI RANK, DROP OFF AND PICK THE SAME ROUTE.	ORTH FREEWAY PASS MTHUNZINI TOLL 18 TURN LEFT TO INYATHI ROAD AND TURN
12.21	FROM STANGER TAXI RANK LEFT BALCOMB STREET, TUR RIGHT TO R102 TURN RIGHT INTO NEW GEELERLAND AND RETURN TO STANGER TYAXI RANK ON THE SAME ROUTE	DROP OFF AND PICK UP PASSENGERS AND
12.22	FROM STANGER TAXI RANK TURN INTO BALCOMB STREE PASSING STANGER POLICE STATION TURN INTO R102 TU TO NKOBONGO TOWNSHIP DROP OFF AND PICK UP PASS RANK ON THE SAME ROUTE.	RN RIGHT INTO CEMETERY ROAD PROCEED
12.23	FROM STANGER TAXI RANK TURN RIGHT TO BALCOMB ST STREET PROCEED STANGER PASSING POLICE STATION J CROSSING AND TURN RIGHT INTO NTSHAWINI AREA THEI AND PICK PASSENGERS AND RETURN TO STANGER TAXI	OIN R102 TURN RIGHT AT GLEDOW N LEFT AT MAGANGA COTTAGE TO DROP
12.24	FROM STANGER TAXI RANK TURN INTO BALCOMB STREE LEFT INTO R102 TURN LEFT TO DARNALL ROAD TURN LEF NYATHIKAZI DROP OFF AND PICK UP PASSENGER AND RE SAME ROUTE	T AND PROCEED NYATHIKAZI PROCEED TO
12.25	FROM STANGER TAXI RANK LEFT TO BALCOMB STREET T RIGHT TO KING SHAKA ROAD PROCEED ALONG DOESBUF AND DROP OFF PASSENGERS AND RETURN TO STANGER	RG ROAD TURN LEFT TO SANSOSI PICK UP
12.26	FROM STANGER TAXI RANK TURN INTO BALCOMB STREE PASSING STANGER POLICE STATION TURN INTO R102 INT SCHOOL ROAD PROCEED TO NKOBONGO TOWNSHIP DRO RETURN TO STANGER TAXI RANK ON THE SAME ROUTE	O SHAKASKRAAL CBD TURN RIGHT INTO
12.27	FROM STANGER TAXI RANK TURN LEFT TO BALCOMB STF TURN RIGHT INTO KING SHAKA, TURN LEFT INTO MAHATM STREET ALONG SHAKAVILLE, DROP OFF PASSENGER ANI INTO SHAKAVILLE STREET LEFT TO SCHOOL STREET LEF NOBAMBA RIGHT TO MFECANE AND DROP OFF AND PICK STANGER TAXI RANK ON THE SAME ROUTE.	IA GANDI ROAD TURN RIGHT INTO CATO D PICK UP TURN LEFT TO BAUHINIA RIGHT T TO MDIMA RIGHT TO MAFAVUKE, RIGHT TO
12.28	FROM STANGER TAXI RANK TURN LEFT TO BALCOMB STF PROCEED AND TURN RIGHT TO JOIN R102 ALONG R102 TU CROSSOVER N2 FREEWAY INTO SHEFIELD BEACH ROAD OFF PASSENGERS PASSING CBD TO BP GARAGE TO SHE PASSENGERS AND RETURN TO STANGER TAXI RANK ON	JRN LEFT SALT ROCK ROAD AND PROCEED SHEFIELD BEACH ROAD DROP FIELD BEACH DROP OFF AND PICK UP
12.29	FROM STANGER TAXI RANK TURN INTO BALCOMB STREE PASSING STANGER POLICE STATION TURN INTO R102 TU SCHOOL TURN LEFT PROCEED TO SHOMBELA TOWNSHIP RETURN TO STANGER TAXI RANK ON THE SAME ROUTE	RN RIGHT TO ZIHLABATHINI PASSING LLOYD
12.30	FROM STANGER TAXI RANK TURN LEFT INTO BALCOMB S ROAD TURN LEFT INTO R102 PROCEED TURN LEFT BDWC HLOMENDLINI TOWNSHIP DROP OF AND PICK UP PASSEN ON THE SAME ROUTE.	OD ROAD PASS BP GARAGE PROCEED
12.31	FROM STANGER TAXI RANK TURN INTO BALCOMB STREE PROCEED PASSING STANGER POLICE STATION TURN RIG TOWNSHIP DROP OFF AND PICK UP PASSENGER AND RE ROUTE.	HT R102 PROCEED TUR4 RIGHT TETE
12.32	FROM STANGER TAXI RANK TURN LEFT TO BALCOMB STF BEFORE PASSING GROUTVILLE HIGH SCHOOL THEN INTO DROP OFF AND PICK UP PASSENGERS and RETURN TO S	D226 AT THEMBENI ONE (MJOSTY STOP) TO



Department: Transport **Province of KwaZulu-Natal** 



OCT REGION: ALL

12.33 FROM STANGER TAXI RANK LEFT INTO BALCOMB STREET TURN LEFT INTO CHIEF ALBERT LUTHULI STREET PROCEED PASSING STANGER POLICE STATION TURN RIGHT TO JOIN R102 TURN LEFT TINLEY MANOR ROAD PASS UNDERNEATH THE BRIDGE PROCEED STRAIGHT TO TINLEY MANOR PICK UP AND DROP OFF AND PICK UP PASSENGERS AND RETURN TO STANGER TAXI RANK ON THE SAME ROUTE.

	transport         Department:         Transport         Province of KwaZulu-Natal		GAZETTE LGKZNG44-2016- OCT REGION: ALL	
1)	Application Number: APP0082060	2)	Gazette Number: LGKZNG44-2016-OCT	
3)	Applicant: PM NGCAMU ID NO. 8402195721089 Association: STANGER TAXI OWNERS ASSOCIATION	4)	Applicant Address: P OP BOX 4555 KWADUKUZA 4450	
5)	Existing Licence Holder: NOT APPLICABLE ID NO. NOT APPLICABLE	6)	Existing Licence Holder Address: NOT APPLICABLE	
7)	Type of application: NEW OPERATING LICENCE	8)	Operating Licence Number: NOTAVAILABLE	
9)	Vehicle Type: MINIBUS	10)	1 X 15 (SEATED) + 0 (STANDING)	
11)	Region: ILEMBE			
12.1	Route 1.Stanger to DarnalFrom Stanger taxi rank at the Balcomb Street, turn right into Gledowmill Road, turn le and drop passengers) proceed and turn right, cross a b passengers at the corner of Nallah and Samardee Roa	eft into F pridge to	R102 turn left into D 159 cross railway bridge (pick wards Hullet Sugarmill drop off and pick up	
12.2	Balcomb Street, turn right into Gledowmill Road, turn le Zinkwazi, Fort Pearson Tugela, turn left to join D 258 p	Route 2.Stanger to MandeniFrom Stanger taxi rank at the corner of Cato and Balcomb Street, turn left into Balcomb Street, turn right into Gledowmill Road, turn left to join R102 proceed passing Newgeudeland, Darnal, Zinkwazi, Fort Pearson Tugela, turn left to join D 258 proceed and turn right into P459 proceed and turn left at the set of robots, proceed and turn left into Mandeni taxi rank, drop off passengers and pick up passengers to Stanger taxi rank using the same route.		
12.3	right into Balcomb Street, turn left into Cato Street, turn Luthuli Street, join R74, pass Maphumulo, pass Krans proceed passing Seven Oak, pass New Hanover proce	Route 3.Stanger to PietermaritzburgFrom Stanger taxi rank right at the corner of Cato and Balcomb Street, turn right into Balcomb Street, turn left into Cato Street, turn right into Mahtma Ghandi Street which becomes Albert Luthuli Street, join R74, pass Maphumulo, pass Kranskop and proceed with R74 proceed and turn left into R33 proceed passing Seven Oak, pass New Hanover proceed with R33 and turn left to Bhambatha Road which becomes Dr Chota Motala Road becoming Church Street turn left to Pietermaritzburg taxi rank (drop off and pick		
12.4	Balcomb Street, turn right into Gledowmill Road, turn le into R66, turn right into R102 to Mthunzini, pass Mtunzi pass Hluhluwe, pass Mkhuze, turn right into P522/1 pa Ophondweni and drop off passengers proceed and join	Route 4.Stanger to ManguziFrom Stanger taxi rank at the corner of Cato Street and Balcomb Street, turn left into Balcomb Street, turn right into Gledowmill Road, turn left into R102 passing Mandini ,Gingindlovu and turn left into R66, turn right into R102 to Mthunzini, pass Mtunzini , pass Empangeni using R102 join N2 to Mtubatuba pass Hluhluwe, pass Mkhuze, turn right into P52/1 pass Jozini proceed and turn right into P55/2 proceed to Ophondweni and drop off passengers proceed and join R22, proceed until Manguzi then turn right into Manguzi taxi rank (Drop off and pick up passengers and back to Stanger taxi rank )		
12.5	Route 5.Stanger to Ballito BayFrom Stanger taxi rank at the corner of Cato and Balcomb Street, turn left into Balcomb Street, turn right into Gledowmill Road, turn right into R102 pass Ntshawini, Mellville, Groutville start picking up and dropping off at Etete proceed to Shakaskraal railway station (pick and drop) proceed and turn left into Salt Rock Road cross N2 Freeway proceed pass Sizani school, pass Shell garage, pass Salt Rock Hotel ,join Dolphin Crescent Road ,join Ocean Drive, join Dolphin Crescent proceed and turn right into Compensation Beach Boulevard Road proceed and turn into taxi stop next to Spar (drop off and pick up passengers), Return using Compensation Beach Road , turn left to join Hawkins Road, left into Ballito Drive pass Caltex garage proceed to a traffic circle and turn left into Ballito business park (drop off and pick up passengers) Return to Stanger taxi rank using Ballito Drive turn left to join N2 proceed turn left to join Salt Rock Road, turn right to join R102 pass Umhlali police station, pass Stanger police station join Albert Luthuli Street , turn right into Balcomb Street and turn left into Stanger taxi rank (drop off and pick up passengers).			
12.6	Into Stanger taxl rank ( drop off and pick up passengers). FROM STANGER TAXI RANK TURN LEFT INTO BELCOMB STREET TURN LEFT TO GLEDOW MILL TURN RIGHT INTO KING SHAKA STREET TURN LEFT INTO R74 PASS STANGER KEARSENEY, DROP OFF PASSENGERS PASS KWANYONGO SPAZA SHOP AT MADUNDUBE AND DROP OF PASSENGERS TURN LEFT TO GLENDALE ROAD PASSING NYASENI STORE TO EMKHAMBINI STOP AT MADUNDUBE, DROP OFF AND PICK UP AT RETURN TO STANGER TAXI RANK ON THE SAME ROUTE.			



Department: Transport **Province of KwaZulu-Natal** 



OCT REGION: ALL

12.7	Route 5.Stanger to Ballito BayFrom Stanger taxi rank at the corner of Cato and Balcomb Street, turn left into Balcomb Street, turn right into Gledownill Road, turn right into R102 pass Ntshawini, Mellville, Groutville start picking up and dropping off at Etete proceed to Shakaskraal railway station (pick and drop) proceed and turn left into Salt Rock Road cross N2 Freeway proceed pass Sizani school, pass Shell garage, pass Salt Rock Hotel ,join Dolphin Crescent Road ,join Ocean Drive, join Dolphin Crescent proceed and turn right into Compensation Beach Boulevard Road proceed and turn into taxi stop next to Spar (drop off and pick up passengers), Return using Compensation Beach Road , turn left to join Hawkins Road, left into Ballito Drive pass Caltex garage proceed to a traffic circle and turn left into Ballito business park ( drop off and pick up passengers) Return to Stanger taxi rank using Ballito Drive turn left to join N2 proceed turn left to join Salt Rock Road, turn right to join R102 pass Umhlali police station, pass Stanger police station join Albert Luthuli Street , turn right into Balcomb Street and turn left into Stanger taxi rank ( drop off and pick up passengers).
12.8	FROM STANGER TAXI RANK TURN LEFT INTO BALCOMB STREET, RIGHT INTO GLEDOW MILL ROAD TURN LEFT INTO R102 TURN RIGHT INTO R74 PROCEED TO BLYTHEDALE BEACH TO DROP OFF AND PICK UP PASSENGERS AND RETURN TO STANGER TAXI RANK ON THE SAMEROUTE.
12.9	FROM STANGER TAXI RANK TURN RIGHT INTO GLEDOW MILL ROAD, TURN RIGHT INTO R102 PROCEED ALONG R102 TURN LEFT AND PASS GROUTVILLE CLINIC PASS ALDENVILLE PRIMARY SCHOOL PASS THE CHARLOTEDALE RAILWAY STATION AT TURN LEFT TO CHARLOTEDALE INFORMAL SETTELMENT, PICK UP AND DROP PASSENGERS AND RETURN TO STANGER TAXI RANK ON THE SAME ROUTE.
12.10	FROM STANGER TAXI RANK RIGHT TO BALCOMB STREET LEFT TO CHIEF ALBERT STREET PROCEED PASSING STANGER POLICE STATION TURN RIGHT TO R102 PASSING CRANBROOK ROAD PROCEED ALONG CRANBOOK ROAD AND PASS ZILUNGISELE PRIOMARY SCHOOL AND MGIGIMBE PRIMARY SCHOOL BOTH ON THE LEFT AND AT CRANBROOK PICK AND DROP PASSENGERS AND RETURN TO STANGER TAXI RANK ON THE SAME ROUTE.
12.11	FROM STANGER TAXI RANK RIGHT INTO BALCOMB STREET LEFT INTO GLEDOMILL ROAD TURN RIGHT INTO KING SHAKA ROAD PROCEED ALONG DOESBURGH ROAD TURN LEFT TO P10 PASS SHAKAMBULA PASS EMPUMELELO CLINIC LEFT INTO DORINGKOP DROP AND PICK UP PASSENGERS AND RETURN ON TO STANGER TAXI RANK ON THE SAME ROUTE.
12.12	FROM STANGER TAXI RANK RIGHT BALCOMBE STREET TURN LEFT TO CHIEF ALBERT LUTHULI STREET PROCEED PASSING STANGER POLICE STATION TURN RIGHT TO R102 PROCEED ALONG R102TURN RIGHT ON COMPENSATION ROAD PROCEED TO DRIEFONTEIN TAXI RANK DROP AND PICK UP PASSENGERS AND RETURN TO STANGER TAXI RANK ON THE SAME ROUTE.
12.13	FROM STANGER TAXI RANK TURN LEFT TO BALCOMB STREET TURN RIGHT TO GLEDOW MILL TURN LEFT TO R102 NORTH, PROCEED STRAIGHT UNTIL TURN LEFT TO R34 TURN RIGHT TO UNNAMED ROAD AFTER MAXWELL TURN RIGHT TO COMMERCIAL ROAD AND TURN RIGHT INTO EMPANGENI B RANK. DROP OF AND PICK UP PASSENGERS AND RETURN TO STANGER TAXI RANK ON THE SAME ROUTE
12.14	FROM STANGER TAXI RANK TURN LEFT TO BALCOMB TURN RIGHT TO GLEDOW MILL ROAD, LEFT TO R102 TURN RIGHT TO JOIN R74 PROCEED STRAIGHT UNTIL YOU JOIN N2 SOUTH FREEWAY PROCEED AND TURN TO THE FIRST LEFT TURN OFF TURN RIGHT TO D226 AND CROSS OVER N2 FREEWAY, TURN TO THE FIRST RIGHT PALM LAND PASSING B&B TO ETHEMBENI TWO DROP OFF AND PICK UP PASSENGERS AND RETURN TO STANGER TAXI RANK ON THE SAME ROUTE
12.15	FROM STANGER TAXI RANK TURN LEFT TO BALCOMB STREET TURN RIGHT INTO GLEDOW MILL ROAD CROSS R102 THEN PROCEED ALONG GLEDOW MILL ROAD PASSING GLEDOW SUGAR MILL DROP OFF PASSENGERS TO GLEDOW MINI MARKET AND DROP OFF AND PICK UP PASSENGERS PROCEED TO GLEDOW MILL MINI MARKET AND DROP OFF AND PICK UP PASSENGERS AND RETURN TO STANGER TAXI RANK IN THE SAME ROUTE.
12.16	FROM STANGER TAXI RANK TURN LEFT INTO BELCOMB STREET TURN LEFT INTO GLEDOW MILL ROUTE, RIGHT INTO KING SHAKA STREET LEFT INTO R74, PROCEED AND TURN LEFT INTO DURBAN STREET INTO GREYTOWN TAXI RANK DROP OFF AND PICK UP PASSENGERS RETURN TO STANGER TAXI RANK ON THE SAME ROUTE.
12.17	FROM STANGER TAXI RANK TURN INTO BALCOMB STREET TURN LEFT INTO CHIEF ALBERT STREET PASSING STANGER POLICE STATIONTURN RIGHT TO JOIN R102 PASSING NONHLEVU HIGH SCHOOL AT GROUTVILLE DROP OFF AND PICK UP PASSENGER AND TURN RIGHT TO D393 AT GROUTVILLE DROP OFF AND PICK UP PASSENGERS AND RETURN TO STANGER TAXI RANK ON THE SAME ROUTE
12.18	FROM STANGER TAXI RANK TURN RIGHT TO BALCOMB STREET AND LEFT TO ALBERT LUTHULI STREET JOIN R102 PROCEED AND TURN RIGHT TO NOKUKHANYA LUTHULI STREET PASS LUTHULI MUSEUM TURN LEFT AT THE T JUNCTION PASS THE GRAVE YARD AT MELANDA TO DROP OF AND PICK UP PASSENGERS AND RETURN TO STANGER TAXI RANK ON THE SAME ROUTE.

	transport         Department:         Transport         Province of KwaZulu-Natal	GAZETTE LGKZNG44-2016- OCT REGION: ALL
12.19	FROM STANGER TAXI RANK RIGHT INTO BALCOMB STREET LE INTO KING SHAKA PROCEED INTO DOESBURG ROAD, LEFT INT PICK UP PASSENGERS AND RETURN TO STANGER TAXI RANK	TO LINDELANI ROAD DROP OFF AND
12.20	FROM STANGER TAXI RANK LEFT ONTO BALCOMB STREET TU LEFT INTO R102 RIGHT INTO R74 PROCEED TO JOIN N2 NORTH PLAZA, PROCEED UNTIL TURN RIGHT TO JOIN TO JOIN R618 T RIGHT INTO MTUBATUBA TAXI RANK, DROP OFF AND PICK UP THE SAME ROUTE.	H FREEWAY PASS MTHUNZINI TOLL URN LEFT TO INYATHI ROAD AND TURN
12.21	FROM STANGER TAXI RANK LEFT BALCOMB STREET, TURN RI RIGHT TO R102 TURN RIGHT INTO NEW GEELERLAND AND DR RETURN TO STANGER TYAXI RANK ON THE SAME ROUTE.	GHT TO GLEDOW MILL ROAD TURN OP OFF AND PICK UP PASSENGERS AND
12.22	FROM STANGER TAXI RANK TURN INTO BALCOMB STREET TU PASSING STANGER POLICE STATION TURN INTO R102 TURN R TO NKOBONGO TOWNSHIP DROP OFF AND PICK UP PASSENG RANK ON THE SAME ROUTE.	RIGHT INTO CEMETERY ROAD PROCEED
12.23	FROM STANGER TAXI RANK TURN RIGHT TO BALCOMB STREE STREET PROCEED STANGER PASSING POLICE STATION JOIN CROSSING AND TURN RIGHT INTO NTSHAWINI AREA THEN LEI AND PICK PASSENGERS AND RETURN TO STANGER TAXI RAN	R102 TURN RIGHT AT GLEDOW FT AT MAGANGA COTTAGE TO DROP
12.24	FROM STANGER TAXI RANK TURN INTO BALCOMB STREET TU LEFT INTO R102 TURN LEFT TO DARNALL ROAD TURN LEFT AN NYATHIKAZI DROP OFF AND PICK UP PASSENGER AND RETUR SAME ROUTE	ND PROCEED NYATHIKAZI PROCEED TO
12.25	FROM STANGER TAXI RANK LEFT TO BALCOMB STREET TURN RIGHT TO KING SHAKA ROAD PROCEED ALONG DOESBURG R AND DROP OFF PASSENGERS AND RETURN TO STANGER TAX	OAD TURN LEFT TO SANSOSI PICK UP
12.26	FROM STANGER TAXI RANK TURN INTO BALCOMB STREET TU PASSING STANGER POLICE STATION TURN INTO R102 INTO SI SCHOOL ROAD PROCEED TO NKOBONGO TOWNSHIP DROP O RETURN TO STANGER TAXI RANK ON THE SAME ROUTE	HAKASKRAAL CBD TURN RIGHT INTO
12.27	FROM STANGER TAXI RANK TURN LEFT TO BALCOMB STREET TURN RIGHT INTO KING SHAKA, TURN LEFT INTO MAHATMA G, STREET ALONG SHAKAVILLE, DROP OFF PASSENGER AND PIC INTO SHAKAVILLE STREET LEFT TO SCHOOL STREET LEFT TO NOBAMBA RIGHT TO MFECANE AND DROP OFF AND PICK UP F STANGER TAXI RANK ON THE SAME ROUTE.	ANDI ROAD TURN RIGHT INTO CATO CK UP TURN LEFT TO BAUHINIA RIGHT MDIMA RIGHT TO MAFAVUKE, RIGHT TO
12.28	FROM STANGER TAXI RANK TURN LEFT TO BALCOMB STREET PROCEED AND TURN RIGHT TO JOIN R102 ALONG R102 TURN CROSSOVER N2 FREEWAY INTO SHEFIELD BEACH ROAD PRO OFF PASSENGERS PASSING CBD TO BP GARAGE TO SHEFIELI PASSENGERS AND RETURN TO STANGER TAXI RANK ON THE	LEFT SALT ROCK ROAD AND CEED SHEFIELD BEACH ROAD DROP D BEACH DROP OFF AND PICK UP
12.29	FROM STANGER TAXI RANK TURN INTO BALCOMB STREET TU PASSING STANGER POLICE STATION TURN INTO R102 TURN F SCHOOL TURN LEFT PROCEED TO SHOMBELA TOWNSHIP DRO RETURN TO STANGER TAXI RANK ON THE SAME ROUTE	RIGHT TO ZIHLABATHINI PASSING LLOYD
12.30	FROM STANGER TAXI RANK TURN LEFT INTO BALCOMB STREE ROAD TURN LEFT INTO R102 PROCEED TURN LEFT BDWOOD I HLOMENDLINI TOWNSHIP DROP OF AND PICK UP PASSENGER ON THE SAME ROUTE.	ROAD PASS BP GARAGE PROCEED
12.31	FROM STANGER TAXI RANK TURN INTO BALCOMB STREET TU PROCEED PASSING STANGER POLICE STATION TURN RIGHT F TOWNSHIP DROP OFF AND PICK UP PASSENGER AND RETURN ROUTE.	R102 PROCEED TUR4 RIGHT TETE
12.32	FROM STANGER TAXI RANK TURN LEFT TO BALCOMB STREET BEFORE PASSING GROUTVILLE HIGH SCHOOL THEN INTO D22 DROP OFF AND PICK UP PASSENGERS and RETURN TO STAND	6 AT THEMBENI ONE (MJOSTY STOP) TO



Department: Transport **Province of KwaZulu-Natal** 



OCT REGION: ALL

12.33 FROM STANGER TAXI RANK LEFT INTO BALCOMB STREET TURN LEFT INTO CHIEF ALBERT LUTHULI STREET PROCEED PASSING STANGER POLICE STATION TURN RIGHT TO JOIN R102 TURN LEFT TINLEY MANOR ROAD PASS UNDERNEATH THE BRIDGE PROCEED STRAIGHT TO TINLEY MANOR PICK UP AND DROP OFF AND PICK UP PASSENGERS AND RETURN TO STANGER TAXI RANK ON THE SAME ROUTE.

		<b>transport</b> Department: Transport Province of KwaZulu-Natal			GAZETTE LGKZNG44-2016- OCT REGION: ALL
1)	Application I	Number: APP0082089	2)	Gazette Number: LGP	KZNG44-2016-OCT
3)	Applicant: N ID NO. 56011 Association:		4)	Applicant Address: P.O BOX 141948 MADEDENI 2951	
5)	Existing Lice ID NO. NOT /	APPLICABLE	6)	Existing Licence Hole NOT APPLICABLE	der Address:
7)	Type of appl	ication: NEW OPERATING LICENCE	8)	Operating Licence N	umber: 258973
9)	Vehicle Type	: MINIBUS	10)	1 X 15 (SEATED) + 0	(STANDING)
11)	Region: AMA	JUBA			
12.1	1 ROUTE 1 From KwaHofina Canan Section new settlement housing and the riverside proceed straight on road between Section 3 and Riverside Housing at four way stop proceed straight via Methodist Church via Section 1 Clinic and Taxi Rank,turn right at Section 1 Rank proceed straight turn left at KwaMavuso Corner house proceed straight turnleft at Lutheran Church proceed straight run right at Embongolweni Church,via BP Garage via Amajuba District Office Ikhwezi Section and via SAPS Station Madadeni at robot turn right to Ingagane intersection,turn right at the robot crossing Ingagane River via Matukusa New Township at Keyway Motors (Mastukusa) robot proceed straight via Railway Station Karbochem,turn left enter Road N11 and turn right into Allen Street to Newcastle,via Arbor Park Town Houses,proceed on Allen Street enter Newcasle,turn left at Kirkland Street,turn right at Voortrekker Street proceed straight across Terminus Street Taxi Rank return with same route to Madadeni Township.Turn right at Keyway Motors robot into Albert Wesswls Road via Emabhodini (Newcasle Textile Industries and heavy engineering industry),proceed straight Engen Garage via Four way stop proceed straight,turn right at robot via Kardbro Testing Station,turn right enter Hardwick Street,turn left at Kings Hotel into Harding Street proceed straight,turn right at Kirklands Street,turn right at Kirklands			dist Church via Section 1 uso Corner house proceed h,via BP Garage via ight to Ingagane p at Keyway Motors d N11 and turn right into Newcasle,turn left at t Taxi Rank return with wwls Road via Emabhodini Garage via Four way stop k Street,turn left at Kings ers,into Allen Street	
12.2	ROUTE 1				
	From Kwa Section 3 Taxi Rank turn left at District Of right at the (Matukusa Allen Stre Kirkland S the same OR Turn right heavy eng robot via P proceed s Kirkland S approved	NI TO NEWCASTLE Hofina eCanan Section new settlement housin and Riverside Housing at four way stop proceed , turn right at Section 1 rank proceed straight, turn Lutheran Church proceed straight, turn right E fice Ikhwezi Section and via SAPS Station Made e robot crossing Ingagane River via Railway St a) robot proceed straight via Railway Station Ka et to Newcastle, via Arbor Park Town Houses, treet, turn right at Voortrekker Street proceed s route to Madadeni Township. at Keyway Motors robot into Albert Wessels R jineering industry. Proceed straight via Engine Kardbro Testing Station, turn right enter Hardwit traight, turn right at BP Garage and Brad lows treet, turn right into Voortrekker Street proceed Taxi Rank. Return with same route to Madade	ed stra turn le mbon dadeni ation M arboch proce straigh oad vi Garag ick Str Furnis d straig ni Tow	ight via Methodist Churc ft at KwaMavuso Corner golweni Church, via BP at Robot, turn right to Ir Matukusa New Township em, turn left enter Road ed on Allen Street enter t across Terminus Street a Emabhodini (Newcast e. Via Four way stop pro eet, turn left at Kings Ho hers, into Allen Street pro ght across Terminus Street nship.	ch via Section 1 Clinic and r house proceed straight, Garage, via Amajuba ngagane intersection, turn p at Keyway Motors I N11 and turn right into Newcastle, turn left at et Taxi Rank. Return with le Textile Industries and oceed straight, turn right at otel into Harding Street roceed straight, turn left at eet enter Newcastle
12.3		0 MADADENI SHOPPING CENTRE TO ALL S is within Madadeni Township. Pick and drop to			



Department: Transport **Province of KwaZulu-Natal** 



**REGION: ALL** 

12.4 ROUTE 10 JOBSTOWN / EMASONDEZA ROUTE From Kwadanisa stop Jobstown, turn right on Road D1335, Via Zuka Trust Farm, turn left Jobstown School and Isikhalisezwe S. Primary School, proceed across Theku River, via Maskraal proceed straight, enter Section Madadeni, turn right at Iscor Hostel, via Iscor Hostel (Ingqayi Hostel) proceed straight turn left at eMatsheni Amhlophe, turn right at corner house KwaMdlalose proceed straight turn left Shoprite Checkers enter Checkers approved Taxi Rank off-load and return with same route to Masondeza. ALTERNAIVE ROUTE From KwaMdlalose corner house proceed straight via Checkers Shopping Center, via Section 3 Clinic, turn right at road intersection proceed straight via KwaSibali turn left at Methodist Church proceed straight via Section 1 Taxi Rank via Ekhuzani, via Embongolweni, via BP Garage, via Ikhwezi Section, via Madadeni Police Station at the robot turn left proceed straight enter Magistrate and Welfare Office parking and load / offload. Return the same route to Madadeni Checkers. ROUTE 26 FROM MADADENI TO SECTION 6 IN NEWCASTLE TO NONGOMAFrom Madadeni Section 6 12.5 proceed straight to Cavan Farm robot, turn left road intersection enter P483 road, via Osizweni to Utrecht, turn right at Utrecht Road intersection enter R34 road proceed straight via Nhlazadelo School, turn left at Blood River enter R33 and R34 to Vryheid proceed straight at cross roads before reaching Vryheid on reaching R34 road proceed straight via Bhekuzulu Township enter R69 road Louwsburg, proceed straight via Driefontein, via Coronation, turn right enter R618 road via Ngome Forest, via Benedict Hospital to Nongoma Town proceed straight enter Nongoma Taxi Rank, return same route to Madadeni Section 6 and Newcastle. 12.6 ROUTE 12 FROM MADADENI TO OSIZWENI TOWNSHIP From Magistrate Office, Madadeni Township, turn left enter road between Section 2 and Municipality Offices. Turn right at BP Garage proceed straight via Imbongolweni Church, via Khuzani Shopping Centre via Methodist Church. Sections 1 proceed straight at four way stop on road between riverside houses and Section 3 turn right at KwaMaboya. Via eHashini stop. Via St Hohn Church, turn right at Checkers Shopping Center via Clinic Section 3, turn left at Clinic, and proceed via Madadeni Library, via Beer Wholesale Deport, via Mazibuye Testing Station. Proceed straight, at Zenzele Shopping Center, turn right and turn left via Madadeni Hospital road between Section 6 and Madadeni Hospital, turn left at Amazulu High School, turn right at road intersection (road between Section 6 and section7), via Madoda Shopping Enterprise, turn right at Madadeni Brewery via Moyomuhle Taxi Rank, turn left at the robot enter road to Osizweni and Utrecht via nine mile stop, via Blaaubosch area, turn right at Empangeni, turn left enter Osizweni Township (South), proceed straight via Qhubimfundo S. P. School and via Xolani High School. Turn right at KwaMashu stop. Turn left at Mphazima Restaurant and Hlanganani Shopping Centre, proceed straight, turn right at road intersection via Osizweni Business are, via Post Office (Osizweni) and S.A.P.S. Station, turn left proceed straight to Top Tank, turn left KwaMbhoko (Sand Supply Deport) via Long Homes Housing, turn right at Matsheketsheni Section, via Kwa Bob Shopping Centre, and Maskophasini, turn left at Depot. On the third road from Khuzani Shopping Centre, turn right via KwaMakhanya Shopping Center, turn right at Kwa Vilakazi corner house, via 5 Star Čentre and Fire Station Osizweni, and turn right at T.V. Liquor Store. Proceed Straight via Kakalaspan Area (rural area) via Millennium Cash Store. Empompini return same route to Madadeni Township. 12.7 ROUTE 15 FROM NEWCASTLE TAXI RANK AND FROM MADADENI SECTION 6 TO VRYHEID From Newcastle Taxi Rank in Newcastle proceed straight across Terminus Street, into Voortrekker Street, turn left at Kirkland street, turn right at Allan Street (Main Street) proceed straight via Arbor Park Suburbs, turn left enter N11 Road proceed straight, turn right into P483 proceed straight turn left at Cavern robot to (pick up point) Section 6 return the same road to Cavern robot, turn left at Robot, enter P483 road, via Osizweni to Utrecht, turn right at Utrecht road intersection enter R34 road proceed.

X	Image: style="text-align: center;">transport         Department:         Transport         Province of KwaZulu-Natal	GAZETTE LGKZNG44-2016- OCT REGION: ALL
12.8	ROUTE 11 SIBHASHA (KILBARCHAN) From Newcastle Taxi Rank, turn left into Terminus Str Street, turn left at Kirkland Street, and turn right at Allen Street." OR ALTERNATIVE From Newcastle Taxi Rank, turn right at Terminus Street, turn left Hospital via Provincial Hospital Newcastle Prison turn right into Allen Street, proce Road, turn right to Indian Village return same route across N11, left into Kilbarcher return same route turn left into Ingagane Road, turn left to Kilbarchen Golf Club ret Buthelezi Street via Old PowerStation. Proceed straight into Ingagane Township to 3rd Avenue at Ingagane Township Office return with same route to Madadeni. ALT Newcastle Taxi Rank proceed across Terminus Street, turn left at Voortrekker Stree proceed straight turn left at Sutherland Street via Pick N Pay Shopping center via T Hospital Street proceed straight turn right Allen Street via Arbor Park Suburb, turn P483 Road to Madadeni, Osizweni and Utrecht, turn right Karbochem via Karboch Point Cemetery, proceed straight enter Vezibuhle Settlement (known as Empongp route to Newcastle approved Taxi Rank. ALTERNATIVE TO ROUTE 11Turn right turn left to Vezibuhle	at Sutherland Street, turn left at ed turn right intoN11 Ladysmith o Village, turn left at 4th Avenue urn same route turn left, at urn left into Ingagane Club into 'ERNATIVE ROUTE From et, turn right at Kirkland Street, Fechnikon SA. Turn left at left enter N11 turn right into em proceed straight via Roy ongweni) return with the same to Ballangeigch and return and
12.9	ROUTE 21 NEWCASTLE TAXI RANK TO NEWCASTLE TOWNLANDS From Tax left at Voortrekker Street turn left into Kirkland Street, turn left into Allen Street, pro Drakensburg Drive proceed straight, via Monte Vista, turn left into Aquamarine Driv Road proceed straight turn right at Drakensburg Drive, turn left into Victoria Road p Lodge, Checkers Shopping Centre, turn right at robot into Allen Street pick and dro same route to Newcastle Taxi Rank.	ceed straight turn right at ve, turn right into Amethyst proceed straight via Amajuba
12.10	ROUTE 45 FROM NEWCASTLE TO DUNDEEFrom Newcastle approved Taxi Ran Street, enter Voortrekker Street turn left to Kirkland Street, turn right enter Allen Str proceed straight turn left to R621 via NDH enter proceed straight via Hutternsprut to Landman Street turn left enter Dundee approved Taxi Rank return with same router	reet, proceed turn left to N11 urn left to Dundee enter
12.11	ROUTE 19 NEWCASTLE TO DURBAN From Newcastle approved Taxi rank, proceed across Voortrekker Street, turn left into Kirkland Street, turn right enter Allen Street procee turn left to Helpmekkar, turn right to Peters Road, turn right to Colenso Road, turn left to Alice Street, turn left to Albert Road, turn right to Mngeni Road enter approve Umngeni Road and Osborn Road. Return with the same route to Newcastle.	ed straight, turn right to N11, left to R103, turn left to N3, turn
12.12	ROUTE 27 FROM NEWCASTLE TO EMPANGENI From Madadeni Section 6 and Newcastle Taxi Rank. From Newcastle Taxi Rank p into Voortrekker Street, turn left at Kirkland Street, turn right at Allen Street proceed Suburb, turn left into N11 road proceed straight turn right to P483 road via Blaaubo right at Utrecht Road intersection enter R34 road proceed straight turn left at Blooc proceed straight via Stilwater BP Garage on road to Vryheid, turn right at cross roa proceed on R34 road via Vryheid proceed straight via Melmoth, turn left at Enkwali straight on R34 enter Empangeni Main Road turn right at Boxer Shopping Center e Empangeni, return same route to Madadeni Section 6 Newcastle	d straight via Arbor Park osch Osizweni to Utrecht, turn Iriver enter R33 road and R34 Ids before entering Vryheid ini Ndundulu Area proceed
12.13	ROUTE 16 NEWCASTLE TO ESTCOURT From Newcastle approved Taxi Rank, t to Kirkland Street, turn right enter Allen Street, turn right to N11, turn left to Helpmeright to Colense Road, turn left to R103, enter Alexandra Road, turn right to Hardin Estcourt Taxi rank. Return with the same route to Newcastle.	ekkar, turn to Peters Road, turn g street enter approved
12.14	ROUTE 17 NEWCASTLE TO LADYSMITH From Newcastle approved Taxi Rank p enter Voortrekker Street turn left at Kirkland Street, turn right enter Allen Street, tur Street, turn left enter Ladysmith approved Taxi Rank return with the same route to	n right to N11 join Crawchaw
12.15	ROUTE 39 FROM NEWCASTLE TO FRANKFORT From Newcastle Taxi Rank exit with Voortrekker Street and turn left to 34 Kirkland Street and turn left to road R34 turn right to R103 and turn left to R34 enter with ba and turn right Namahadi Street enter into Approved Taxi Rank in Frankfort and retu	ick street Frankfort with right

	transport         Department:         Transport         Province of KwaZulu-Natal	GAZETTE LGKZNG44-2016- OCT REGION: ALL
12.16	ROUTE 25:FROM NEWCASTLE TO PAULPIETERSBURGFrinterminus Street into Voortrekker Street proceed straight, turn proceed straight via Arbor Park Suburb, turn left enter N11 Ro Osizweni to Utrecht, turn right at Utrecht Road intersection en River enter R33 Road and R34 proceed straight to Vryheid, tu R33 road to Paulpietersburg turn right at Kruger Street proceed same route to Newcastle.	left at Kirkland Street, turn right at Allen Street ad proceed straight, turn right into P483 via ter R34 road proceed straight, turn left at Blood rn left at Stilwater BP Garage proceed straight enter
12.17	ROUTE 42 FROM NEWCASTLE TO NORMANDIEN From Ne left with Sutherland Street turn right with Scott Street to Lenno returning using same route.	
12.18	ROUTE 18 NEWCASTLE TO PITERMARITZBURG From Newcastle appr enter Voortrekker Street, turn left to Kirkland Street, turn right Helpmekkar Road, turn right to Peters Road through Industrial to Church Street, turn left to East Street enter Pietermaritzburg to Newcastle.	enter Allen Street, turn left to N11, turn left to , turn right to Colenso Road, turn right toN3, turn left
12.19	ROUTE 23 FROM NEWCASTLE TAXI RANK TO MONDLO From approv Terminus Street into Voortrekker Street, turn left at Kirkland Si Arbor Park Suburb. Turn left enter N11 Road, Turn right into F Utrecht Road intersection enter Road R34 Road. Proceed stra Road enter P54 Road to Nquthu, turn left at KwaGrace Shopp Mondlo. Turn left to Mondlo Taxi Rank. Return same route to I	treet, turn right at Allen Street proceed straight, Via 483 Road via Osizweni to Utrecht, turn right at hight at Blood River proceed straight across R33 ing Centre proceed straight on that Road enter
12.20	ROUTE 28 FROM NEWCASTLE TO PONGOLA From Newcastle Taxi Rank proceed straight across Terminus Street (Main Street) proceed straight via Arbor Park Suburb tu into R483 via Osizweni to Utrecht turn right at Utrecht road Int Bloodriver Road intersection enter R33 and R34 proceed strai before reaching Vryheid proceed on R34 via Bhekzulu Townsl intersection enter r66 road via Magudu, turn left enter N2 Road same route to Newcastle.	rn left enter N11 road, proceed straight turn right ersection enter R34 road proceed straight turn left at ght via Stilwater BP Garage turn right at cross road hip enter R69 road via Louwsburg turn left at Road
12.21	ROUTE 43 FROM NEWCASTLE TO UTRECHT From Newcastle Taxi Rank with Voortrekker Street turn left to and turn left to join N11 road turn right to Utrecht Road and tur back using the same route.	
12.22	ROUTE 24 FROM NEWCASTLE TAXI RANK TO NQUTHU From approves Taxi Rank in Newcastle proceed straight acros at Kirkland Street, turn right at Allen street proceed straight, vi turn right into P483 Road via Osizweni Road to Utrecht, turn ri Proceed straight at Blood river crossroad proceed across R33 Rank destination, Return same route to Newcastle.	a Arbor Park Suburb, turn left enter N11 Road then ght at Utrecht Road intersection enter R34 Road.
12.23	ROUTE 13 IMPONDO/BAHLOKAZI From Newcastle approved Taxi Rank Gurtherland Street, turn right at Scotts Street, via Pick n Pay S Hotel, enter Boundary Street at Lenoxton Township, proceed via Babs Scrap yard, via Ncandu Combined School, turn left a Sale, turn right to Road D502 to Ekuseni Youth Development At Chempsford Dam, turn right into Road R621 to Bahlokazi H Haigh School via Chemsford Water Works. Return with the sa Chelmsford Dam. Return with the same route to Newcastle ap	Shopping Centre, proceed straight via Capricorna via Caltex Garage (Petrol), via Richview Civic Hall, t Chemsford Road, via Farmers Association Auction Centre, enter Chempsford Road, proceed straight. ligh School. Return with the same Road R621 from me route from Gijima School R621, turn right at

		transport         Department:         Transport         Province of KwaZulu-Natal		GAZETTE LGKZNG44-2016- OCT REGION: ALL
1)	Application	Number: APP0082093	2)	Gazette Number: LGKZNG44-2016-OCT
3)	ID NO. 5601	NS ZIKALALA 1110266087 n: MADADENI TAXI OWNERS ASSOCIATION	4)	Applicant Address: P.O BOX 141948 MADADENI 2951
5)		cence Holder: NOT APPLICABLE APPLICABLE	6)	Existing Licence Holder Address: NOT APPLICABLE
7)	Type of app	blication: NEW OPERATING LICENCE	8)	Operating Licence Number: 252791
9)	Vehicle Typ	De: MINIBUS	10)	1 X 15 (SEATED) + 0 (STANDING)
11)	Region: AN	IAJUBA		
12.1		20 MADADENI SHOPPING CENTRE TO ALL Sons within Madadeni Township. Pick and drop to		ONS From Madadeni Shoprite Shopping Centre to rom and turn to Madadeni Shoprite Shopping
12.2	2 ROUTE 10 JOBSTOWN / EMASONDEZA ROUTE From Kwadanisa stop Jobstown, turn right on Road D1335, Via Zuka Trust Farm, turn left Jobstown School and Isikhalisezwe S. Primary School, proceed across Theku River, via Maskraal proceed straight, enter Section Madadeni, turn right at Iscor Hostel, via Iscor Hostel (Ingqayi Hostel) proceed straight turn left at eMatsheni Amhlophe, turn right at corner house KwaMdlalose proceed straight turn left Shoprite Checkers enter Checkers approved Taxi Rank off-load and return with same route to Masondeza. ALTERNAIVE ROUTE From KwaMdlalose corner house proceed straight via Checkers Shopping Center, via Section 3 Clinic, turn right at road intersection proceed straight via KwaSibali turn left at Methodist Church proceed straight via Section 1 Taxi Rank via Ekhuzani, via Embongolweni, via BP Garage, via Ikhwezi Section, via Madadeni Police Station at the robot turn left proceed straight enter Magistrate and Welfare Office parking and load / offload. Return the same route to Madadeni Checkers.			
12.3	3 ROUTE 11 SIBHASHA (KILBARCHAN) From Newcastle Taxi Rank, turn left into Terminus Street, Turn right at Voortrekker Street, turn left at Kirkland Street, and turn right at Allen Street." OR ALTERNATIVE From Newcastle Taxi Rank, turn right at Terminus Street, turn left at Sutherland Street, turn left at Hospital via Provincial Hospital Newcastle Prison turn right into Allen Street, proceed turn right intoN11 Ladysmith Road, turn right to Indian Village return same route across N11, left into Kilbarchen Village, turn left at 4th Avenue return same route turn left into Ingagane Road, turn left to Kilbarchen Golf Club return same route turn left, at Buthelezi Street via Old PowerStation. Proceed straight into Ingagane Township turn left into Ingagane Club into 3rd Avenue at Ingagane Township Office return with same route to Madadeni. ALTERNATIVE ROUTE From Newcastle Taxi Rank proceed across Terminus Street, turn left at Voortrekker Street, turn right at Kirkland Street, proceed straight turn left at Sutherland Street via Pick N Pay Shopping center via Technikon SA. Turn left at Hospital Street proceed straight enter Vezibuhle Settlement (known as Empongpongweni) return with the same route to Newcastle approved Taxi Rank. ALTERNATIVE TO ROUTE 11Turn right to Ballangeigch and return and turn left to Vezibuhle			



## transport

Department: Transport Province of KwaZulu-Natal



**REGION: ALL** 

12.4	ROUTE 12 FROM MADADENI TO OSIZWENI TOWNSHIP From Magistrate Office, Madadeni Township, turn left enter road between Section 2 and Municipality Offices. Turn right at BP Garage proceed straight via Imbongolweni Church, via Khuzani Shopping Centre via Methodist Church. Sections 1 proceed straight at four way stop on road between riverside houses and Section 3 turn right at KwaMaboya. Via eHashini stop. Via St Hohn Church, turn right at Checkers Shopping Center via Clinic Section 3, turn left at Clinic, and proceed via Madadeni Library, via Beer Wholesale Deport, via Mazibuye Testing Station. Proceed straight, at Zenzele Shopping Center, turn right and turn left via Madadeni Hospital road between Section 6 and Madadeni Hospital, turn left at Amazulu High School, turn right at road intersection (road between Section 6 and Section7), via Madoda Shopping Enterprise, turn right at Madadeni Brewery via Moyomuhle Taxi Rank, turn left at the robot enter road to Osizweni and Utrecht via nine mile stop, via Blaaubosch area, turn right at Empangeni, turn left enter Osizweni Township (South), proceed straight via Qhubimfundo S. P. School and via Xolani High School. Turn right at road intersection via Osizweni Business are, via Post Office (Osizweni) and S.A.P.S. Station, turn left proceed straight to Top Tank, turn left KwaMbhoko (Sand Supply Deport) via Long Homes Housing, turn right at Matsheketsheni Section, via Kwa Bob Shopping Centre, and Maskophasini, turn left at Depot. On the third road from Khuzani Shopping Centere and Fire Station Osizweni, and turn right at T.V. Liquor Store. Proceed Straight via Kakalaspan Area (rural area) via Millennium Cash Store. Empompini return same route to Madadeni Township.
12.5	ROUTE 13 IMPONDO/BAHLOKAZI From Newcastle approved Taxi Rank, turn right at Terminus street, turn left at Gurtherland Street, turn right at Scotts Street, via Pick n Pay Shopping Centre, proceed straight via Capricorna Hotel, enter Boundary Street at Lenoxton Township, proceed via Caltex Garage (Petrol), via Richview Civic Hall, via Babs Scrap yard, via Ncandu Combined School, turn left at Chemsford Road, via Farmers Association Auction Sale, turn right to Road D502 to Ekuseni Youth Development Centre, enter Chempsford Road, proceed straight. At Chempsford Dam, turn right into Road R621 to Bahlokazi High School. Return with the same Road R621 from Haigh School via Chemsford Water Works. Return with the same route from Gijima School R621, turn right at Chelmsford Dam. Return with the same route to Newcastle approved Taxi Rank.
12.6	ROUTE 14 MADADENI TO NEWCASTLE From P1 Section 7(P) proceed straight to Kwamakhulukhulu Supermarket, turn left at the corner proceed straight, turn right Engulubeni or Kusakusa enter M-Section 7, via Eyakho Shopping Complex proceed straight via Ekhamduze Store, turn left at Lokothwayo Brick & Tile Supply, turn right at EkhamduzeLiquor Store enter L Section proceed, straight turn right, at intersection, enter road between Section 7 (L0 and Section 6, turn left proceed straight, via Amazulu High School, turn left at Eyethu Motors Spares. Proceed straight on road between Madadeni Hospital and Section 6, turn left at Zenzele Shopping Centre enter road between Section 5 Madadeni Hospital, proceed straight turn right enter road Section 5 and open veld, via Cripple Centre, via Circuit Office, via Amajuba Technology Centre proceed straight turn left, via Amajuba College, via Magistrates Office, via Madadeni Police Station proceed straight across robot, turn right on P483 road, to Newcastle, via Matukusa new settlement, turn right Keyway robot enter Asiphephe road proceed straight enter Albert Wessels Drive, via Emabhodini proceed straight via Engine Garage, proceed straight across 4 Way stop turn right at robot into Faraday Street, via Kadbro Vehicle Testing enter Hardwick Street, turn or proceed straight, via Vlam Crescent turn right at Hardwick street proceed straight, turn left Kings Hotel enter Harding Street proceed straight, turn left. Allen Street proceed straight, turn left at Kirkland Street, turn right at Voortrekker street proceed straight Terminus enter approved Newcastle Taxi rank. Return same route to P1 Section7.
12.7	ROUTE 15 FROM NEWCASTLE TAXI RANK AND FROM MADADENI SECTION 6 TO VRYHEID From Newcastle Taxi Rank in Newcastle proceed straight across Terminus Street, into Voortrekker Street, turn left at Kirkland street, turn right at Allan Street (Main Street) proceed straight via Arbor Park Suburbs, turn left enter N11 Road proceed straight, turn right into P483 proceed straight turn left at Cavern robot to (pick up point) Section 6 return the same road to Cavern robot, turn left at Robot, enter P483 road, via Osizweni to Utrecht, turn right at Utrecht road intersection enter R34 road proceed.
12.8	ROUTE 16 NEWCASTLE TO ESTCOURT From Newcastle approved Taxi Rank, turn right at Voortrekker, turn left to Kirkland Street, turn right enter Allen Street, turn right to N11, turn left to Helpmekkar, turn to Peters Road, turn right to Colense Road, turn left to R103, enter Alexandra Road, turn right to Harding street enter approved Estcourt Taxi rank. Return with the same route to Newcastle.
12.9	ROUTE 17 NEWCASTLE TO LADYSMITH From Newcastle approved Taxi Rank proceed across Terminus Street enter Voortrekker Street turn left at Kirkland Street, turn right enter Allen Street, turn right to N11 join Crawchaw Street, turn left enter Ladysmith approved Taxi Rank return with the same route to Newcastle.

		<b>transport</b> Department: Transport <b>Province of KwaZulu-N</b>	atal	GAZETTE LGKZNG44-2016- OCT REGION: ALL
12.10	enter Voor Helpmekka	TLE TO PITERMARITZBU trekker Street, turn left to ar Road, turn right to Pete Street, turn left to East St	Kirkland Street, turn right enter A rs Road through Industrial, turn	Faxi rank proceed across Terminus Street, Allen Street, turn left to N11, turn left to right to Colenso Road, turn right toN3, turn left oved Taxi Rank. Return with the same route
12.11	Voortrekke turn left to left to Alice	TLE TO DURBAN From N er Street, turn left into Kirk Helpmekkar, turn right to e Street, turn left to Albert	land Street, turn right enter Aller Peters Road, turn right to Colen	oceed across Terminus Street, turn right at Street proceed straight, turn right to N11, so Road, turn left to R103, turn left to N3, turn enter approved Durban Taxi Rank corner of wcastle.
12.12	left at Voo Drakensbu Road proc Lodge, Ch	rtrekker Street turn left inte urg Drive proceed straight eed straight turn right at D	o Kirkland Street, turn left into Al via Monte Vista, turn left into Ad orakensburg Drive, turn left into V turn right at robot into Allen Stree	IDS From Taxi Rank into Terminus Street turn len Street, proceed straight turn right at quamarine Drive, turn right into Amethyst /ictoria Road proceed straight via Amajuba et pick and drop to and from. Return with
12.13	Terminus Arbor Park Utrecht Ro Road ente	WCASTLE TAXI RANK T Street into Voortrekker Str Suburb. Turn left enter N oad intersection enter Roa r P54 Road to Nquthu, tur	eet, turn left at Kirkland Street, t 11 Road, Turn right into P483 R d R34 Road. Proceed straight at	ti Rank in Newcastle proceed straight across urn right at Allen Street proceed straight, Via oad via Osizweni to Utrecht, turn right at Blood River proceed straight across R33 intre proceed straight on that Road enter stle.
12.14	From appr at Kirkland turn right in Proceed st	WCASTLE TAXI RANK T oves Taxi Rank in Newca I Street, turn right at Allen nto P483 Road via Osizwe	stle proceed straight across Terr street proceed straight, via Arbo eni Road to Utrecht, turn right at sroad proceed across R33 Road	ninus Street into Voortrekker Street, turn left r Park Suburb, turn left enter N11 Road then Utrecht Road intersection enter R34 Road. enter P54 Road to Nquthu approved Taxi
12.15	Street into straight via Utrecht, tu Road and	WCASTLE TO PAULPIE Voortrekker Street procee Arbor Park Suburb, turn rn right at Utrecht Road ir R34 proceed straight to V sburg turn right at Kruger	ed straight, turn left at Kirkland S left enter N11 Road proceed stra tersection enter R34 road proce ryheid, turn left at Stilwater BP 0	xi Rank, proceed straight across Terminus treet, turn right at Allen Street proceed aight, turn right into P483 via Osizweni to ed straight, turn left at Blood River enter R33 Garage proceed straight enter R33 road to ulpietersburg Taxi Rank. Return same route
12.16	proceed st right at Utr enter R33 proceed st Coronatior	raight to Cavan Farm rob echt Road intersection en and R34 to Vryheid proce raight via Bhekuzulu Tow n, turn right enter R618 roa	ot, turn left road intersection enter ter R34 road proceed straight via ed straight at cross roads before nship enter R69 road Louwsburg	NONGOMAFrom Madadeni Section 6 er P483 road, via Osizweni to Utrecht, turn a Nhlazadelo School, turn left at Blood River e reaching Vryheid on reaching R34 road p, proceed straight via Driefontein, via lict Hospital to Nongoma Town proceed Section 6 and Newcastle.

	transport         Department:         Transport         Province of KwaZulu-Natal	GAZETTE LGKZNG44-2016- OCT REGION: ALL		
12.17	ROUTE 27 FROM NEWCASTLE TO EMPANGENI From Madadeni Section 6 and Newcastle Taxi Rank. From Newcastle Ta into Voortrekker Street, turn left at Kirkland Street, turn right at Allen Street Suburb, turn left into N11 road proceed straight turn right to P483 road via right at Utrecht Road intersection enter R34 road proceed straight turn left proceed straight via Stilwater BP Garage on road to Vryheid, turn right at proceed on R34 road via Vryheid proceed straight via Melmoth, turn left a straight on R34 enter Empangeni Main Road turn right at Boxer Shopping Empangeni, return same route to Madadeni Section 6 Newcastle	et proceed straight via Arbor Park a Blaaubosch Osizweni to Utrecht, turn ft at Bloodriver enter R33 road and R34 cross roads before entering Vryheid at Enkwalini Ndundulu Area proceed		
12.18	<ul> <li>8 ROUTE 28 FROM NEWCASTLE TO PONGOLA From Newcastle Taxi Rank proceed straight across Terminus Street turn left at Kirkland Street turn right at Allen Street (Main Street) proceed straight via Arbor Park Suburb turn left enter N11 road, proceed straight turn right into R483 via Osizweni to Utrecht turn right at Utrecht road Intersection enter R34 road proceed straight turn left a Bloodriver Road intersection enter R33 and R34 proceed straight via Stilwater BP Garage turn right at cross road before reaching Vryheid proceed on R34 via Bhekzulu Township enter R69 road via Louwsburg turn left at Road intersection enter r66 road via Magudu, turn left enter N2 Road proceed straight enter Pongola Taxi Rank return same route to Newcastle.</li> </ul>			
12.19	ROUTE 42 FROM NEWCASTLE TO NORMANDIEN From Newcastle Ta left with Sutherland Street turn right with Scott Street to Lennoxton with R returning using same route.			
12.20	ROUTE 43 FROM NEWCASTLE TO UTRECHT From Newcastle Taxi Rank with Voortrekker Street turn left to 34 Kirkland and turn left to join N11 road turn right to Utrecht Road and turn left to Utr back using the same route.			
12.21	ROUTE 45 FROM NEWCASTLE TO DUNDEEFrom Newcastle approved Street, enter Voortrekker Street turn left to Kirkland Street, turn right ente proceed straight turn left to R621 via NDH enter proceed straight via Hutt Landman Street turn left enter Dundee approved Taxi Rank return with sa	er Allen Street, proceed turn left to N11 ternsprut turn left to Dundee enter		
12.22	ROUTE 25:FROM NEWCASTLE TO PAULPIETERSBURGFrom Newcas Terminus Street into Voortrekker Street proceed straight, turn left at Kirkla proceed straight via Arbor Park Suburb, turn left enter N11 Road proceed Osizweni to Utrecht, turn right at Utrecht Road intersection enter R34 roa River enter R33 Road and R34 proceed straight to Vryheid, turn left at St R33 road to Paulpietersburg turn right at Kruger Street proceed straight e same route to Newcastle.	and Street, turn right at Allen Street d straight, turn right into P483 via d proceed straight, turn left at Blood tilwater BP Garage proceed straight enter		

1			transport Department: Transport Province of KwaZulu-Natal		GAZETTE LGKZNG44-2016- OCT REGION: ALL
1)	Ар	plication N	lumber: APP0082097	2)	Gazette Number: LGKZNG44-2016-OCT
3)	ID	NO. 56011	S ZIKALALA 10266087 MADADENI TAXI OWNERS ASSOCIATION	4)	Applicant Address: P.O BOX 141948 MADADENI 2951
5)			nce Holder: NOT APPLICABLE APPLICABLE	6)	Existing Licence Holder Address: NOT APPLICABLE
7)	Ту	pe of appli	cation: NEW OPERATING LICENCE	8)	Operating Licence Number: 255096
9)	Ve	hicle Type	: MINIBUS TAXI	10)	1 X 9-16 (SEATED) + 0 (STANDING)
11)	Re	gion: AMA	JUBA		
12.1		ROUTE 1			
		MADADEN	NI TO NEWCASTLE		
	From KwaHofina eCanan Section new settlement housing and the riverside proceed straight on road between Section 3 and Riverside Housing at four way stop proceed straight via Methodist Church via Section 1 Clinic and Taxi Rank, turn right at Section 1 rank proceed straight, turn left at KwaMavuso Corner house proceed straight, turn left at Lutheran Church proceed straight, turn right Embongolweni Church, via BP Garage, via Amajuba District Office Ikhwezi Section and via SAPS Station Madadeni at Robot, turn right to Ingagane intersection, turn right at the robot crossing Ingagane River via Railway Station Matukusa New Township at Keyway Motors (Matukusa) robot proceed straight via Railway Station Karbochem, turn left enter Road N11 and turn right into Allen Street to Newcastle, via Arbor Park Town Houses, proceed on Allen Street enter Newcastle, turn left at Kirkland Street, turn right at Voortrekker Street proceed straight across Terminus Street Taxi Rank. Return with the same route to Madadeni Township.				
	OR Turn right at Keyway Motors robot into Albert Wessels Road via Emabhodini (Newcastle Textile Industries and heavy engineering industry. Proceed straight via Engine Garage. Via Four way stop proceed straight, turn right at robot via Kardbro Testing Station, turn right enter Hardwick Street, turn left at Kings Hotel into Harding Street proceed straight, turn right at BP Garage and Brad lows Furnishers, into Allen Street proceed straight, turn left at Kirkland Street, turn right into Voortrekker Street proceed straight across Terminus Street enter Newcastle approved Taxi Rank. Return with same route to Madadeni Township.				

			transport Department: Transport Province of KwaZulu-Natal			GAZETTE LGKZNG44-2016- OCT REGION: ALL
1)	Ар	plication N	lumber: APP0082099	2)	Gazette Number: LG	KZNG44-2016-OCT
3)	ID I	<b>NO</b> . 56011	S ZIKALALA 10266087 MADADENI TAXI OWNERS ASSOCIATION	4)	Applicant Address: P.O BOX 141948 MADADENI 2951	
5)			nce Holder: NOT APPLICABLE PPLICABLE	6)	Existing Licence Hol NOT APPLICABLE	der Address:
7)	Тур	be of appli	cation: NEW OPERATING LICENCE	8)	Operating Licence N	umber: 1255495
9)	Veł	hicle Type	: MINIBUS	10)	1 X 15 (SEATED) + 0	(STANDING)
11)	Reg	gion: AMA	JUBA			
12.1			MADADENI SHOPPING CENTRE TO ALL S swithin Madadeni Township. Pick and drop to			
12.2		From New Street and	PROM NEWCASTLE TO FRANKFORT castle Taxi Rank exit with Voortrekker Street a turn left to road R34 turn right to R103 and tu ght Namahadi Street enter into Approved Taxi	rn left	to R34 enter with back s	street Frankfort with right
12.3		left at Voor Drakensbu Road proce Lodge, Che	NEWCASTLE TAXI RANK TO NEWCASTLE trekker Street turn left into Kirkland Street, tur rg Drive proceed straight, via Monte Vista, tur eed straight turn right at Drakensburg Drive, tu eckers Shopping Centre, turn right at robot int e to Newcastle Taxi Rank.	m left i m left i urn left	nto Allen Street, procee nto Aquamarine Drive, t into Victoria Road proc	d straight turn right at turn right into Amethyst eed straight via Amajuba

2		<b>transport</b> Department: Transport <b>Province of KwaZulu-Natal</b>		GAZETTE LGKZNG44-2016- OCT REGION: ALL	
1)	Application	Number: APP0082106	2)	Gazette Number: LGKZNG44-2016-OCT	
3)	Applicant: N ID NO. 74120 Association		4)	<b>Applicant Address:</b> P O BOX 282 HIGHFLATS KWAZULU NATAL	
5)		ence Holder: NOT APPLICABLE APPLICABLE	6)	3306 Existing Licence Holder Address: NOT APPLICABLE	
7)	Type of app	lication: NEW OPERATING LICENCE	8)	Operating Licence Number: LKNKZN0131840	
9)	Vehicle Type	e: MINIBUS	10)	1 X 15 (SEATED) + 0 (STANDING)	
11)	Region: SIS	ONKE			
	From Highflats Taxi Rank, turn left into R612 and proceed to Park Rynie, left into N2 and proceed to Durban, entering Durban along the (M4) Southern Freeway, turn left into Moore Road and proceed to rank 100A in Sydne Road and return to Highflats taxi rank as follows: RETURN ROUTE: 1.1 From Sydney Road Taxi Rank, right into Canberra Road or Mc Donald Road, right into Gale Street and proceed as per route 1 in the opposite direction to Highflats Taxi Rank. INBOUND ROUTE 1.2 Same as route 1 up to M4 then: left into Smith Street or left into Moore Road, right into Warwick Avenue, left into Etna Lane and proceed to Etna Road Taxi Rank, and return substantially along the same routes to Highflats.				
12.2	2 ROUTE 2: HIGHFLATS TO PIETERMARITZBURG From Highflats Taxi Rank, right into and along R612, turn right into R56 and proceed to Port Shepstone Road Taxi Rank in Richmond and return to R56 and proceed to Pietermaritzburg, entering Pietermaritzburg along Richmond Road,Alexandra Road, left into Commercial Road, right into Longmarket Street, left into Old Market Taxi Rank and return along Longmarket Street, right into Boschoff Street, right into Loop Street, left into Commercial Road and return to Highflats along the same route in the opposite direction.				
12.3	ROUTE 3	: HIGHFLATS TO IXOPO			
	return to I	Highflats Taxi Rank along the same route in the		ain street to the Ixopo Taxi Rank in main street and site direction.	
12.4		: HIGHFLATS TO UMZINTO hflats Taxi Rank, turn left into R612 and procee	ed to U	Imzinto Taxi rank and return along the same route.	
12.5	From Hig route.		P73 to	o Hlokozi Taxi Rank and return along the same	
12.6		ROUTE 6: HIGHFLATS TO ST FAITHS From Highflats Taxi Rank to St Faiths Taxi Rank along P68 and return.			



Department: Transport Province of KwaZulu-Natal

12.7 CONDITIONS:

- Passengers may be picked up and / or set down only at designated taxi ranks or taxi stops, which exclude bus stops.
- 2. On inbound trip to Durban, no passengers may be picked up en route from entering N2, until reaching 100A in Sydney road/Etna Lane.
- On the return trip to Highflats, no passengers may be set down until reaching R612.
- Entry or ranking on private property is not permitted without the written permission of the landlord, a copy of which must be supplied to the Board.
- Without having entered into an agreement with other operators on a common route as contemplated by section 88(2)(B)of Act 22 of 2000, the picking up or setting down of passengers on such route is not permitted. A copy of such agreement must be supplied to the Board.
- Rank Permits issued by the respective municipalities must be obtained and produced in respect of all long distance destinations such as Durban and Pietermaritzburg.
- 7. At ranks, whether on street or off street, only taxi that can be accomodated in the dermacated area may occupy the rank. Excess vehicles must hold elsewhere.



#### LGKZNG44-2016-OCT REGION: ALL

	transport         Department:         Transport         Province of KwaZulu-Natal		GAZETTE LGKZNG44-2016- OCT REGION: ALL	
1)	Application Number: APP0082108	2)	Gazette Number: LGKZNG44-2016-OCT	
3)	Applicant: EN DONGO ID NO. 5903140768086 Association: HIGHFLATS TAXI ASSOCIATION	4)	Applicant Address: P O BOX 18770 DALBRIDGE 4014	
5)	Existing Licence Holder: SL DONGO ID NO. 5601075790089	6)	Existing Licence Holder Address: PO BOX 18770 DALBRIDGE KWA ZULU NATAL KWA-ZULU NATAL 4014	
7)	Type of application: DECEASED TRANSFER AND NEW OPERATING LICENCE	8)	Operating Licence Number: LKNKZN0127135	
9)	Vehicle Type: MINIBUS	10)	1 X 15 (SEATED) + 0 (STANDING)	
11) 12.1	Region: SISONKE			
12.2	From Highflats Taxi Rank, turn left into R612 and proceed to Park Rynie, left into N2 and proceed to Durban, entering Durban along the (M4) Southern Freeway, turn left into Moore Road and proceed to rank 100A in Sydney Road and return to Highflats taxi rank as follows: RETURN ROUTE: 1.1 From Sydney Road Taxi Rank, right into Canberra Road or Mc Donald Road, right into Gale Street and proceed as per route 1 in the opposite direction to Highflats Taxi Rank. INBOUND ROUTE 1.2 Same as route 1 up to M4 then: left into Smith Street or left into Moore Road, right into Warwick Avenue, left into Etna Lane and proceed to Etna Road Taxi Rank, and return substantially along the same routes to Highflats.			
12.2	ROUTE 2: HIGHFLATS TO PIETERMARITZBURG From Highflats Taxi Rank, right into and along R612, turn right into R56 and proceed to Port Shepstone Road Taxi Rank in Richmond and return to R56 and proceed to Pietermaritzburg, entering Pietermaritzburg along Richmond Road,Alexandra Road, left into Commercial Road, right into Longmarket Street, left into Old Market Taxi Rank and return along Longmarket Street, right into Boschoff Street, right into Loop Street, left into Commercial Road and return to Highflats along the same route in the opposite direction.			
12.3	B ROUTE 3 : HIGHFLATS TO IXOPO			
	From Highflats Taxi Rank into along R612 to Ixopo, left return to Highflats Taxi Rank along the same route in the same r			
12.4	From Highflats Taxi Rank, turn left into R612 and proce	ed to L	Imzinto Taxi rank and return along the same route.	
12.5	5 ROUTE 5: HIGHFLATS TO HLOKOZI From Highflats Taxi Rank into R612, turn into and along route.	g P73 to	o Hlokozi Taxi Rank and return along the same	
12.6	ROUTE 6: HIGHFLATS TO ST FAITHS From Highflats Taxi Rank to St Faiths Taxi Rank along	P68 an	d return.	



Department: Transport Province of KwaZulu-Natal

12.7 CONDITIONS:

- Passengers may be picked up and / or set down only at designated taxi ranks or taxi stops, which exclude bus stops.
- 2. On inbound trip to Durban, no passengers may be picked up en route from entering N2, until reaching 100A in Sydney road/Etna Lane.
- On the return trip to Highflats, no passengers may be set down until reaching R612.
- Entry or ranking on private property is not permitted without the written permission of the landlord, a copy of which must be supplied to the Board.
- Without having entered into an agreement with other operators on a common route as contemplated by section 88(2)(B)of Act 22 of 2000, the picking up or setting down of passengers on such route is not permitted. A copy of such agreement must be supplied to the Board.
- Rank Permits issued by the respective municipalities must be obtained and produced in respect of all long distance destinations such as Durban and Pietermaritzburg.
- 7. At ranks, whether on street or off street, only taxi that can be accomodated in the dermacated area may occupy the rank. Excess vehicles must hold elsewhere.



#### LGKZNG44-2016-OCT REGION: ALL

		<b>transport</b> Department: Transport <b>Province of KwaZulu-Natal</b>		GAZETTE LGKZNG44-2016- OCT REGION: ALL
1)	Application N	lumber: APP0082117	2)	Gazette Number: LGKZNG44-2016-OCT
3)	ID NO. 84110	V MDLETSHE 95584083 OSIZWENI TAXI ASSOCIATION	4)	Applicant Address: P.O BOX 50130 OSIZWENI 2952
5)	Existing Lice ID NO. 63080	nce Holder: SA VILAKAZI 85430081	6)	Existing Licence Holder Address: P.O. BOX 1026 OSIZWENI NEWCASTLE KWA-ZULU NATAL 3940
7)	Type of appli	cation: NORMAL TRANSFER	8)	Operating Licence Number: LGKZN0103000518
9)	Vehicle Type	: MINIBUS	10)	1 X 15 (SEATED) + 0 (STANDING)
11)	Region: AMA	JUBA		
12.1	TO NEWC left to Khuz Road, proc proceed til to Long Hc Police Stat and turn rig High Scho General Do Area and t Newcastle turn left to Mathukusa till the left o Allen Stree Terminus a	ASTLESTARTING POINTS1. From Section zani Shopping Complex on the intersection to ceed till intersection and turn right to Five Sta l intersection and turn right to Empompini Ce omes Area, proceed and turn left to Top Ran ion Road and on the intersection turn left to ght, proceed and turn left to Empompini, turr ol turn left and turn right to Top Rank, proce ealer, Phumla Mqashi General Dealer, Makh urn left to (R34) Newcastle Road. "To Newca Road till N11 (National Road) turn to left to Kirkland Street turn right to Voortrekker Ro in intersection with (R34) Newcastle Road till off-ramp to Albert Wessel Drive and proceed and turn left to either Murchison or Kirklan	n C Osiz urn left f ar Shopp entre the k, proce Ward S n left to ( ed till Va hasana ( astle."a) N11 the ad and t intersec d to the t	E 1(A) OSIZWENI TAXI ASSOCIATION ROUTES tweni (Bob?s Shopping Complex).ROUTES"(a) Turr to Msomi, Proceed and turn right to Makhanya ping Centre, turn left to Xolani High School Road, en turn left to (R34) Newcastle Road.""(b) Turn right teed until Valley Café intersection and turn right to six, Zamazama, proceed till Makhasana intersection (R34) Newcastle Road.""(c) Proceed to Osizweni alley Café intersection, proceed till Egagasini General Dealer, proceed and turn left to Empompini Proceed from Mathukusa Intersection with (R34) en turn right to Ladysmith Road, Allen Street and to Newcastle Terminus and return.""b) Proceed from ction turn right to N11 (National Road) and proceed third intersection and turn right to Ladysmith Road, t, turn right to Voortrekker Road to Newcastle NDITIONS: NO PICKING UP OR DROPPING OFF

			transport Department: Transport Province of KwaZulu-Natal			GAZETTE LGKZNG44-2016- OCT REGION: ALL
1)	Ар	plication N	Number: APP0082120	2)	Gazette Number: LG	KZNG44-2016-OCT
3)	ID	NO. 72071	S MBANJWA 05671089 ZWARTKOP TAXI ASSOCIATION	4)	Applicant Address: 15 BOTHA RD RIDGE PARK 3201	
5)		isting Lice NO. 42120	nce Holder: ME NYAWO 95235088	6)	Existing Licence Ho P O BOX 27198 MAYORS WALK PIETERMARITZBURG KWA-ZULU NATAL 3201	
7)	Ту	pe of appl	cation: NORMAL TRANSFER	8)	Operating Licence N	lumber: LKNKZN0123230
9)	Ve	hicle Type	: NOT AVAILABLE	10)	1 X 15 (SEATED) + 0	(STANDING)
11)	Re	gion: UMG	GUNGUNDLOVU			
12.1		ZWARTKO	ED ROUTES OP TAXI ASSOCIATION GUBESHE TO RETIEF STREET TERMINAL			
		INBOUND				
			beshe Terminus into and along P399 into ZM <sup>2</sup> Mayors walk ( M80), into and along Berg Stre			
	1.2 FROM RETIEF STREET TERMINAL TO GUBESHE					
		оитвои	ND			
	- From Retief Street Terminal into Berg Street, left into East Street, left into Boom Street, right into Retief Street, left into Victoria Road which becomes Winston Road and right into Mayors Walk which becomes Swartkop road and into Sweetwaters road (M80), into M139, into ZM109, into P399 and proceed to Gubeshe Terminus.					

X		transport Department: Transport Province of KwaZulu-Natal		GAZETTE LGKZNG44-2016- OCT REGION: ALL
12.2	ROUTE 2			
	2.1 FROM	HILTON COLLEGE, VIA HILT	ON SHOPPING CENTRE TO PI	ETERMARITZBURG CITY TERMINAL
	INBOUND			
	N3, into D			eturn to N3 intersection and right into Ind left into Longmarket Street and left
	2.2 FROM	CITY TERMINAL (FREEDOM	SQUARE) TO HILTON COLLEG	GE.
	into the N3 forward ro - ALTERN	Terminal (Freedom Square), r 8, into Hilton (Quarry Shopping ( ute in reverse; ATIVELY;	Centre), return to Hilton and proc	Boshoff Street, into Chatterton Road, ceed to Hilton College; as per the
			right into Church Street, and left Iton College as per the forward i	t into N3, into Hilton ( Quarry Shopping route in reverse.
12.3	INBOUND	veka- Bhekizizwe School (D113 Swartkop Road, into Mayors w		T TERMINAL 109, into MR139, into Sweetwaters treet to the rank at the corner of Retief
	3.2 FROM	RETIEF STREET TERMINAL	O ZAYEKA- BHEKIZIZWE SCH	HOOL
	left into Vid	ief Street Terminal into Berg St ctoria Road which becomes Wir	ston Road and right into Mayors	o Boom Street, right into R etief Street, s Walk which becomes Swartkop road proceed to Zayeka- Bhekizizwe School
12.4	ROUTE 4			
	4.1 FROM	· · · · · ·	ETERMARITZBURGH, RETIEF	STREET TERMINAL
	- From Bho	obhonoma, into and along P399	into ZM109, into MR139, into S erg Street to the rank at the corr	weetwaters Road, into Swartkop Road, her of Retief and Berg Street.
	4.2 FROM	RETIEF STREET TERMINAL	O BHOBHONOMA (D1130)	
	OUTBOUN	ND		
	left into Vid	ctoria Road which becomes Wir		o Boom Street, right into R etief Street, s Walk which becomes Swartkop road proceed to Bhobhonoma.

X		transport Department: Transport Province of KwaZulu-Natal		GAZETTE LGKZNG44-2016- OCT REGION: ALL
12.5	INBOUND - From Ezi into Mayor 5.2 FROM OUTBOUN - From Re left into Vio	bonivini, into and along P399 i s walk ( M80), into and along RETIEF STREET TERMINAL ND tief Street Terminal into Berg S ctoria Road which becomes W	nto ZM109, into MR139, into Sweetwa Berg Street to the rank at the corner o	f Retief and Berg Street. om Street, right into Retief Street, lk which becomes Swartkop road
12.6	INBOUND - From Mb 6.2 FROM OUTBOUN	utshana, into p139 and proced HILTON HOTEL TO MBUTSI	l to Hilton Hotel direct. IANA (A3683)	
12.7	INBOUND - From Gu Wilson Ro Street Rar 7.2 FROM OUTBOUN	beshe Terminus, into MR139, ad, into Zeederburgh Road wh ik. SOMME STREET RANK TO ND mme Street Rank, into Main R	OMME STREET RANK ( BELL TO HA into Hilton, into N3, into Carel Orhtma ich becomes Main Road, into Morling GUBESHE bad which becomes Zeederburgh, into 39 and proceed to Gubeshe Terminus	nn Road, into District Road, into Street and proceed to Somme o Wilson Road, District Road, into
12.8	INBOUND - From Mb into Mayor 8.2 FROM OUTBOUR - From Re left into Vid	utshana, into and along P399 s walk (M80), into and along E RETIEF STREET TERMINAL ND tief Street Terminal into Berg S ctoria Road which becomes W	into ZM109, into MR139, into Sweetw erg Street to the rank at the corner of	Retief and Berg Street. om Street, right into Retief Street, lk which becomes Swartkop road
12.3	Charter Se		n KZN only.No picking up or setting do	own of passengers en route.

	transport Department: Transport Province of KwaZulu-Natal		GAZETTE LGKZNG44-2016- OCT REGION: ALL
1)	Application Number: APP0082121	2)	Gazette Number: LGKZNG44-2016-OCT
3)	Applicant: C NGOBESE ID NO. 6706275271084 Association: FYNNLAND TAXI OWNERS ASSOCIATIO	<b>4)</b> DN	Applicant Address: 892 KWA MAKHUTHA AMANZIMTOTI DURBAN KWA-ZULU NATAL 4126
5)	Existing Licence Holder: NOT APPLICABLE ID NO. NOT APPLICABLE	6)	Existing Licence Holder Address: NOT APPLICABLE
7)	Type of application: NEW OPERATING LICENCE	8)	Operating Licence Number: LKNKZN0127859
9) 11)	Vehicle Type: MINIBUS Region: DURBAN CENTRAL	10)	1 X 13 (SEATED) + 0 (STANDING)
12.1	2. WARWICK AVENUE RANK 105 RIGHT INTO LIN ROAD, LEFT INTO MOORE ROAD, JOINING M4 IN DRIVE RIGHT TO DOONE ROAD, AND THEN INTO PARSONS ROAD, LEFT TO TARA ROAD, LEFT TO TO OLD MISSION ROAD, RIGHT TO BLUFF ROAD ROAD, END OF ISLANDVIEW CIRCLE TURN BACK ROAD, LEFT TO DONEGAL ROAD, RIGHT TO LIGH MISSION ROAD, RIGHT TO BRIGHTON ROAD, LEI LEFT TO GREYS INN ROAD,LEFT TO BRIGHTON ROAD,LEFT TO EDWINSWALES DRIVE (WEST) TH M4 INKOSI LUTHULI FREEWAY THEN OFF RAMP STREET,RIGHT INTO POINT ROAD LEFT TO SHEI WARWICK AVENUE RANK 105.	KOSI LUT ) BRIGHT ) GRAYS , RIGHT 1 K, THEN F HT HOUS FT TO ET ROAD, RI HEN LEFT TO VICT(	THULI FREEWAY, LEFT TO EDWINSWALES ON ROAD, RIGHT TO WADE ROAD, LEFT TO INN ROAD, RIGHT TO BRIGHTON ROAD, LEFT TO LIGHT HOUSE ROAD, LEFT TO ISLANDVIEW RIGHT TO TURNERS STREETINTO BLUFF E ROAD LEFT TO BLUFF ROAD, LEFT TO OLD TRICK ROAD, LEFT TO POSTLOOPER ROAD, GHT TO DOON ROAD RIGHT TO BLUFF TO RECREATION ROAD PROCEEDING ONTO DRIA EMBANKMENT LEADING INTO WINDER
12.2	<ul> <li>APPROVED ROUTES</li> <li>FYNNLANDS MINIBUS TAXI ASSOCIATION</li> <li>WARWICK AVENUE RANK 105 RIGHT INTO LIN</li> <li>INTO MOORE ROADINTO THE ON RAMP, M4 INKO DRIVE RIGHT TO DOON ROAD, AND THEN LEFT</li> <li>PARSONS ROAD, LEFT TO TARA ROAD, LEFT TO TO OLD MISSION ROAD, RIGHT TO BLUFF ROAD ROAD, END TO ISLANDVIEW CIRCLE TURN BACL ROAD, LEFT TO DONEGAL ROAD, RIGHT TO LIG MISSION ROAD, RIGHT TO BRIGHTON ROAD, LE</li> <li>LEFT TO GRAYS INN ROAD, LEFT TO BRIGHTON COAST ROAD – DROP OFF PASSENGERS AT RA LEFT TO EDWINSWALES DRIVE, RIGHT TO SARN ROAD LEFT TO WARWICK AVENUE INTO TAXI RA</li> </ul>	DSI LUTH TO BRIGH GRAYS , RIGHT 1 ., THEN R HTHOUS FT TO ET ROAD, L NK 93 IN IIA ROAD	ULI FREEWAY, LEFT TO EDWIN SWALES HTON ROAD, RIGHT TO WADE ROAD, LEFT TO INN ROAD, RIGHT TO BRIGHTON ROAD,LEFT TO LIGHTHOUSE ROAD, LEFT TO ISLANDVIEW RIGHT TO TURNERS STREETINTO BLUFF E ROAD,LEFT TO BLUFF ROAD, LEFT TO OLD TRICK ROAD,LEFT TO POSTLOOPER ROAD, EFT TO BLUFF ROAD, RIGHT TO SOUTH CLAIRWOOD, RIGHT TO SOUTH COAST ROAD,
12.3	1. WARWICK AVENUE RANK 105 RIGHT INTO LIN WILLIAMS ROAD, LEFT INTO MOORE ROAD, JOIN EDWINSWALES DRIVE RIGHT TO DOON ROAD, A ROAD LEFT TO PARSONS ROAD, RIGHT TO TAR, ROAD, LEFT TO HIGHBURY ROAD, INTO ROBERT LIGHTHOUSE ROAD, LEFT TO BLUFF ROAD, LEF LEFT TO ETTRICK ROAD,LEFT TO POSTLOOPER ROAD, RIGHT TO DOON ROAD RIGHT TO BLUFF LEFT TO RECREATION ROAD PROCEEDING ONT VICTORIA EMBANKMENT LEADING INTO WINDEF SHEPSTONE ROAD LEFT TO SMITH STREET, RIG	NING M4 I ND THEN A ROAD, I PLACE, T TO OLE ROAD, L ROAD, L O M4 INM R STREET	NKOSI LUTHULI FREEWAY, LEFT TO NINTO BRIGHTON ROAD, RIGHT TO WADE LEFT TO OSLEN ROAD, RIGHT TO KINGSLEY LEFT TO MARINE DRIVE PROCEEDING TO MISSION ROAD, RIGHT TO BRIGHTON ROAD, EFT TO GREYS INN ROAD, LEFT TO BRIGHTON EFT TO EDWIN SWALES DRIVE (WEST) THEN (OSI LUTHULI FREEWAY THEN OFF RAMP TO T, RIGHT INTO POINT ROAD LEFT TO





OCT

**REGION: ALL** 

12.4 4. FROM HOLDING AREA ON ISLAND VIEW ROAD LEFT TO TURNER STREET, PROCEED TO IRAN ROAD, LEFT TO BAYHEAD ROAD, RIGHT TO SOUTH COAST ROAD PROCEEDING TO MAYDON ROAD, LEFT INTO MOORE ROAD, RIGHT TO WARWICK AVENUE AND PROCEED TO WARWICK AVENUE TAXI RANK.

		S	transport Department: Transport Province of KwaZu	ulu-Natal			GAZETTE LGKZNG44-2016- OCT REGION: ALL
1)	Applicat	ion l	Number: APP008212	25	2)	Gazette Number: LG	KZNG44-2016-OCT
3)	Applican ID NO. 68	nt: P 8031 tion:	HILANI TERENCE N 26161083 DURBAN LONG DIS	GWENYA	4)	Applicant Address: P459 IMBIZA ROAD KWAMASU 4360	
5)			ence Holder: CHRIS 85373087	TOPHER NGWENYA	6)	Existing Licence Hol 41 SOLLY CRESCEN 48 SUMMER SANDS NORTH BEACH 4001	
7)	Type of a	appl	ication: DECEASED	TRANSFER	8)	Operating Licence N LGKZN1303000035	umber:
9)	Vehicle 1	Гуре	: MINIBUS		10)	1 X 15 (SEATED) + 0	(STANDING)
11)	Region:	DUF	BAN CENTRAL				
12.1	<ul> <li>ROUTE 12</li> <li>From approved Taxi Rank in Durban to approved Taxi Rank in Babanango direct and return</li> <li>Forward Trip</li> <li>Route:</li> <li>From Cartwright Flats Taxi Rank into Umgeni Road turn into Argyle Road and join M4 proceed to N2 at Ballito, into and along the N2 to R66, into and along R66, left into and along R68 to Taxi Rank at Babanango and return.</li> <li>Return Trip</li> <li>Route:</li> <li>From Babanango Taxi Rank into and along R68, into and along R66, into N2, join M4 at Ballito; proceed along M4 to Durban, right into Argyle Road, left into Umgeni Road, right into Leopold Street, right into Warwick Avenue, right into Alice Street, left into Albert Street, to Cartwright Flats Taxi Rank.</li> </ul>						
12.2	From Forwa Route From join M Ross Return Route From along Leopo	ROUTE 15 From approved Taxi Rank in Durban to approved Taxi Rank in Eshowe direct and return Forward Trip Route: From Crabbe Street Taxi Rank, left into Osborne Street into First Avenue / Stamfordhill Road into Argyle Road join M4 proceed to N2 at Ballito, continue along N2 to R66, into and along R66, to Eshowe, into and along John Ross Highway, into Osborne Road to Eshowe Taxi Rank and return. Return Trip Route: From Eshowe Taxi Rank into Osborne Road, into and along John Ross Highway, into and along R66, into and along N2, join M4 at Ballito, proceed along M4 to Durban, right into Argyle Road, left into Umgeni Road, right into Leopold Street, right into Warwick Avenue, right into Alice Street, left into Albert Street, Umgeni Road to Crabbe Street Taxi Rank.			Il Road into Argyle Road owe, into and along John and along R66, into and nto Umgeni Road, right into		
12.3	ROUT 1. Fro Forwa Route From Leopo Dunda Return Route From R103,	m ap ard tr Crat old S ee in n Tri e: Victo , join	ip obe Street Taxi Rank treet join N3 and pro to and along R68 int p oria Street Taxi Rank	, into Osborne Street, ceed along N3 to R10 o Dundee and turn to into and along R68, i and along N3 to Durb	, into First / )3 at Colen Victoria St into and ale	in Dundee direct and re Avenue join Epsome Ro so, along R103 join N1 reet Taxi Rank in Dund ong R692, into and alon tch Road, Alice Street,	oad, Umgeni Road into 1 proceed to R692 to ee and return. ng N11, into and along

	transport Department: Transport Province of KwaZulu-Natal	GAZETTE LGKZNG44-2016- OCT REGION: ALL
12.4	ROUTE3. From approved Taxi Rank in Durban to approved Taxi Rank In Richardsbay direct and return Forward Trip Route: From Crabbe Street Taxi Rank, into Osborne Street, into First Avenue / Stamfo M4 proceed to N2 at Ballito, into and along N2 to R34, into and along R34 (Joh Bullion Road, into Kruger Rand Road to Richardsbay Taxi Rank and return. Return Trip Route: From Richardsbay Taxi Rank, into Kruger Rand road, into and along Bullion roa Highway), into and along N2, join M4 at Ballito, proceed along M4 to Durban, ri Umgeni road, right into Leopold Street, right into Warwick avenue, right into Alia Umgeni Road into Crabbe Street Taxi Rank.	n Ross Highway), into and along ad, along R34 (John Ross ight into Argyle Road, left into
12.5	ROUTE 5. From approved Taxi Ranks in Durban to approved Taxi Ranks in Hluhluwe dire Forward Trip Route: From Crabbe Street Taxi Rank, into Osborne Street, into First Avenue / Stamfo M4 proceed to N2 at Ballito, into and along N2 to R22 at Hluhluwe into and alon Hluluwe Taxi Rank and return. Return Trip Route: From Hluluwe Taxi Rank, into Main Road, into and along R22, into and along N 4 to Durban, right into Argyle Road, left into Umgeni Road, right into Leopold right into Alice Street, left into Albert Street, into Umgeni Road to Crabbe Stree	ordhill Road into Argyle Road join ng R22, to Main Road Hluluwe, into J2, join M4 at Ballito; proceed along Street, right into Warwick Avenue,
12.6	ROUTE 6. From approved Taxi Ranks in Durban to approved Taxi Ranks in Newcastle dir Forward Trip Route: From Crabbe Street Taxi Rank, into Osborne Street, into First Avenue into Eps Street, into and along N3 and proceed to R103 at Colenso into and along R103 turn into Allen Street, into Kirkland Street, Voortrekker Street to Newcastle Taxi Return Trip Route: From Newcastle Taxi Rank into Voortrekker Street, into Kirkland Street, into All and along R103, join N3 at Colenso, into and along N3 to Durban, into Old Dut	ome Road and turn into Leopold 3, into and along N11 to Newcastle, i Rank and return. len Street, into and along N11, into
12.7	ROUTE 7. From approved Taxi Rank in Durban to approved Taxi Rank in Ladysmtih direct Forward Trip Route: From Crabbe Street Taxi Rank, into Osborne Street into First Avenue, join Eps Leopold Street join N3 and proceed along N3, from N3 onto R103 at Colenso jo Queen Street to Ladysmith Taxi Rank and return. Return Trip Route: From Ladysmith Taxi Rank into Queen Street, into N11, into and along R103, jo N3 to Durban, into Old Dutch Road, Alice Street, left into Albert Street, Umgeni	ome Road, Umgeni Road into bin N11 into Ladysmith and turn at oin N3 at Colenso, into and along

X		transport Department: Transport Province of KwaZulu-Na	tal	GAZETTE LGKZNG44-2016- OCT REGION: ALL
12.8	Forward T Route: From Crat M4 procee R102 to EI Return Trij Route: From Emp passing G left into Ur Street, into Forward T Route: From Crat M4 procee R102, into Return Trij Route: From "B" F Gingindlov right into L	oved Taxi Rank in Durban rip obe Street Taxi Rank, into C ed to N2 at Ballito, into and mpangeni, left into and alor o angeni "A" Taxi Rank into a ingindlovu, into and along N ngeni Road, right into Leop o Umgeni Road to Crabbe S rip obe Street Taxi Rank, into C ed to N2 at Ballito, into and and along Tanner Road (E o Rank Empangeni Rail into a ru, into N2, join M4 at Ballito	to approved Taxi Ranks in Empangeni direct Osborne Street, into First Avenue / Stamford along N2 to R66, into and along R66 by par- ing John Ross Highway to Empangeni "A" Ta and along John Ross Highway, right into R1 N2, join M4 at Ballito, proceed along M4 to R old Street, right into Warwick Avenue, right Street taxi Rank. Osborne Street, into First Avenue / Stamford along N2 to R66, into and along R66 by par- impangeni Rail), to "B" Rank Empangeni Rai and along Tanner Road, into and along R10 p, proceed along M4 to Durban, right into A arwick Avenue, right into Alice Street, left in	dhill Road into Argyle Road join ssing Gingindlovu, into along axi Rank and return. 102, into and along R66 by Durban, right into Argyle Road, into Alice Street, left into Albert dhill Road into Argyle Road join ssing Gingindlovu into and along ail and return. 02, into and along R66 by passing rgyle Road, into Umgeni Road,
12.9	Forward T Route: From Crab proceed to Melmoth T Return Trip Route: From Melr along M4 t	oved Taxi Ranks in Durbar rip be Street Taxi Rank, left in N2 at Ballito, into and alor axi Rank and return. o noth Taxi Rank into Victoria o Durban, right into Argyle	to approved Taxi Rank in Melmoth direct a to Osborne, into First Avenue / Stamfordhil ng N2 to R66, into and along R66 to Melmor a Street, into and along R66, into and along Road, left into Umgeni Road, right into Leo o Albert Street, into Umgeni Road to Crabb	II Road into Argyle Road join M4 th, into and Victoria Street to N2, join M4 at Ballito; proceed pold Street, right in to Warwick
12.10	ROUTE 4. From approved Taxi Ranks in Durban to approved Taxi Ranks in Mahlabathini direct and return Forward Trip Route: From Crabbe Street Taxi Rank, into Osborne Street, into First Avenue / Stamfordhill Road into Argyl join M4 proceed to N2 at Ballito, into and along N2 to R66, into and along R66 by passing Eshowe, i R34, right into and along R66 to Ulundi, into Princess Magogo Street to Ulundi Taxi Rank and return Return Trip Route: From Ulundi Taxi Rank into Princess Mgogo Street, into and along R66, into and along R34, into and by passing Eshowe, into and along N2, join M4 at Ballito, proceed along M4 to Durban, right into Argy into Umgeni Road, right into Leopold Street, right into Warwick Avenue, right into Alice Street, left int Street, into Umgeni Road to Crabbe Street Taxi Rank.		dhill Road into Argyle Road and y passing Eshowe, into and along axi Rank and return. d along R34, into and along R66 Durban, right into Argyle Road, left	

	transport         Department:         Transport         Province of KwaZulu-Natal	GAZETTE LGKZNG44-2016- OCT REGION: ALL	
12.11	ROUTE 2. From approved Taxi Rank in Durban to approved Taxi Rank in Kranskop direct Forward Trip Route: From Cartwright Flats Taxi Rank into Umgeni Road turn into Argyle Road and ji proceed along N2 into and along R74 by passing Stanger to Kranskop, right int Kranskop Taxi Rank and return. Return Trip Route: From Kranskop Taxi Rank, into Main Road, into and along R74 by passing Stan Ballito; proceed along M4 to Durban, right into Argyle Road, left into Umgeni Ro into Warwick Avenue, right into Alice Street, left into Albert Street to Cartwright	ioin M4 proceed to N2 at Ballito, to Main Road Kranskop to nger, into and along N2, join M4 at oad, right into Leopold Street, right	
12.12	ROUTE 10. From approved Taxi Rank in Durban to approved Taxi Rank in Mandini direct a Forward Trip Route: From Cartwright Flats Taxi Rank into Umgeni Road turn into Argyle Road and j into and along N2 until R245, into and along R245 via Darnall to R102, into and into and along main road Mandini to Amatikulu ranking at the Mandini Taxi Ran Return Trip Route: From Mandini Taxi Rank into and along Main Road from Amatikulu, into R258, into and along R245, into N2, join M4 at Ballito, proceed along M4 to Durban, ri Umgeni Road, right into Leopold Street, right into Warwick Avenue, right into Al Cartwright Flats Taxi Rank.	ioin M4 proceed to N2 at Ballito, d along R102 to R258 into Mandini, nk and return. into and along R102 via Darnall ight into Argyle Road, left into	
12.13	ROUTE 13. From approved Taxi Ranks in Durban to approved Taxi Ranks in Manguza direct and return Forward Trip Route: From Cartwright Flats Taxi Rank into Umgeni Road turn into Argyle Road and join M4 proceed to N2 at Ballito, into and along N2, into and along R38, into and along R38 by passing Jozini into and along R22 to Kwangwanase, into Main Road Kwangwanase to Kwangwanse Taxi Rank and return. Return Trip Route: From Kwangwanase Taxi Rank into Main Road, into and along R22, into and along R38 passing Jozini, into and along N2, join M4 at Ballito, proceed along M4 to Durban, right into Argyle Street, left into Umgeni Road, right into Leopold Street, right into Warwick Avenue, right into Alice Street, left into Albert Street, to Cartwright Flats Taxi Rank.		
12.14	ROUTE 14. From approved Taxi Rank in Durban to approved Taxi Rank in Mtubatuba direct and return Forward Trip Route: From Crabbe Street Taxi Rank, left into Osborne Street into First Avenue / Stamfordhill Road into Argyle Road join M4 proceed to N2 at Ballito, into and along N2 to Bhoboza Road (Mtubatuba) into and along Bhoboza Road, into and along Riverview Road, into and along John Ross Road, into and along Nyathi Road to Mtubatuba Taxi Rank and return. Return Trip Route: From Mtubatuba Taxi Rank, into and along Nyathi Road, into and along John Ross Road, into and along Riverview Road, into and along Bhoboza Road, into and along N2, join M4 at Ballito, proceed along M4 to Durban, right into Argyle Road, left into Umgeni Road, right into Leopold Street, right into Warwick Avenue, right into Alice Street, left into Albert Street, Umgeni Road to Crabbe Street Taxi Rank.		

	transport         Department:         Transport         Province of KwaZulu-Natal	GAZETTE LGKZNG44-2016- OCT REGION: ALL			
12.15	ROUTE 16 From approved Taxi Rank in Durban to approved Taxi Rank in Mkuze direct and Forward Trip Route: From Cartwright Flats Taxi Rank into Umgeni Road turn into Argyle Road and jo into and along N2 right into Mkuze Main Road, into Eagle Avenue to Mkuze Tax Return Trip Route: From Mkuze Taxi Rank into Eagle Avenue, into Main Road, into and along N2, j M4 to Durban, right into Argyle Road, left into Umgeni Road, right into Leopold S right into Alice Street, left into Albert Street to Cartwright Flats Taxi Rank.	oin M4 proceed to N2 at Ballito, ki Rank and return. join M4 at Ballito; proceed along			
12.16	ROUTE 20. From approved Taxi Rank in Durban to approved Taxi Rank in Hlabisa direct and return Forward Trip Route: From Crabbe Street Taxi Rank left into Osborne Street, into First Avenue / Stamfordhill Road into Argyle Road join M4 proceed to N2 at Ballito, into and along N2 to R618 at Mtubatuba, into and along R618 to Taxi Rank at Hlabisa and return. Return Trip Route: From Hlabisa Taxi Rank into and along R618, into and along N2, join M4 at Ballito; proceed along M4 to Durban, right into Argyle Road, left into Umgeni Road, right into Leopold Street, right into Warwick Avenue, right into Alice Street, left into Albert Street, Umgeni Road to Crabbe Street Taxi Rank.				
12.17	ROUTE 21. From approved Taxi Rank in Durban to approved Taxi Rank in Vryheid direct and return Forward Trip Route: From Crabbe Street Taxi Rank left into Osborne Street, into First Avenue, Stamfordhill Road join M4 proceed to N2 at Ballito into and along N2, to R66 via Gingindlovu into and along R34 via Melmoth and continue to Vryheid East on R34 join Stretch Street and turn at Bocret Street to Vryheid Taxi Rank and return. Return Trip Route: From Vryheid Taxi Rank into Bocret Street, into Stretch Street, into R34 West, into and along R34 via Melmoth, into and along R66 via Gingindlovu, into and along N2, join M4 at Ballito, proceed along M4 to Durban, right into Argyle Road, left into Umgeni Road, right into Leopold Street, right into Warwick Avenue, right into Alice Street, left into Albert Street, Umgeni Road to Crabbe Street Taxi Rank. NB: RETURN JOURNEY The return trip is the forward trip in reverse save and except where one way streets in city areas do not allow th whereupon the route shall be as close as possible to that of the forward trip and as prescribed by the relevant Local Authority.				

X		<b>transport</b> Department: Transport <b>Province of KwaZulu-Na</b>	atal	GAZETTE LGKZNG44-2016- OCT REGION: ALL
12.18	ROUTE 1 From appr Forward T Route: From Cart to Harrisr Mc Cabe 3 Return Tri Route: From Fick R711 via I Street, left Alternative From Fick Crompton Street left	vincial Routes B. roved Taxi Rank in Durban rip wright Flats taxi rank into a nith into and along R712, in Street, into and along Toorr p sburg Taxi Rank into and a Ficksburg, into and along R into Albert Street, into Car ely via Pinetown on return to sburg Taxi Rankto N3 int	nto and along R711 via Fouriesberg, i n Street to Taxi Rank in Ficksburg and 2712 to Harrismith into And along N3 to twright Flats Taxi Rank. rips to Durban (Drop passengers only to and along M13 to Pinetown into and aradise Valley into and along N3 to D ight Flats Taxi Rank.	along Leopold Street into and along N3 into and along R26 to Ficksburg, into d return et into and along R26, into and along o Durban, into Old Dutch Road, Alice /): d along Old Main Road right into
12.19	return Forward T Route: From Crati into and a Road, And Johannes Return Tri Route: From War into and a	roved Taxi Rank in Durban rip bbe Street / Osborne Street long N3 by passing Pieterm derson Street, Troy Street, I burg and return. p nderers Street Taxi Rank in long M2 East, into and alor	-	anderers Street Taxi Rank n Street, into and along Harrow Road, naritzburg to Durban, into Old Dutch
12.20	Forward T Route: From Cart Harrismith Qwaqwa Alternative Phuthaditj Return Tri Route: From Qwa into and a Rank. Alternative From Qwa Crompton left into Al	roved Taxi Rank in Durban rip wright Flats Taxi Rank into from Harrismith along R71 Faxi Rank and return. elyinto and along N3 to F aba, Mampoi Street to Qwa p aqwa Taxi Rank into and alk long N3 to Durban, into Olo ely via Pinetown on return to aqwa Taxi Rankto N3 into	12, into and along R57 to Phuthaditjab R74, into and along R74, to R712, into aqwa Taxi Rank and return. ong Mampoi Street, into and along R5 I Dutch Road, Alice Street, left into Alt rips to Durban (Drop passengers only o and along M13 to Pinetown into and Paradise Valley into and along N3 to D ats Taxi Rank.	ong Leopold Street, into and along N3 to ba into and along Mampoi Street to b and along R712, into and along R57 to 57, into and along R712 to Harrismith, bert Street, into Cartwright Flats Taxi /):

	transport Department: Transport Province of KwaZulu-Natal	GAZETTE LGKZNG44-2016- OCT REGION: ALL
12.21	ROUTE 8 From approved Taxi Rank in Durban to approved Taxi Rank in Ginging Forward Trip Route: From Crabbe Street Taxi Rank, into Osborne Street, into First Avenue proceed to N2 at Ballito, proceed along the N2 to R258, into and along Street, Gingindlovu, continue along Main Street to Gingindlovu Taxi Ra Return Trip Route: From Gingindlovu Taxi Rank into Main Street, into and along R258, into to Durban, right into Argyle Road, left into Umgeni Road, right into Leo right into Alice Street, left into Albert Street, into Umgeni Road to Crab	/Stamfordhill Road into Argyle Road join M4 g R258, into and along road R102 to Main ank and return. to N2, join M4 at Ballito; proceed along M4 opold Street, right into Warwick Avenue,
12.22	ROUTE 17. From approved Taxi Rank in Durban to approved Taxi Rank in Stange Forward Trip Route: From Cartwright Flats Taxi Rank into Umgeni Road turn into Argyle Ro R214 via Umhlali, join R102 via Shakaskraal turn into Chief Albert Lutt Dukuza/Stanger Taxi Rank and return. Return Trip Route: From KwaDukuza / Stanger Taxi Rank into Balcombe Road, into Chief Shakaskraal, into R214 via Umhlali , into and along M4 to Durban, into into Leopold Street, right into Warwick Avenue, right into Alice Street In Taxi Rank.	bad and join M4, into and along M4, into huli Street into Balcombe Road to Kwa f Albert Luthuli Street, join the R102 via b Argyle Road, left into Umgeni Road, right
12.23	ROUTE 8 ELANDSKOP INBOUND Route Description From (Origin) : Elandskop – Zondi Store Taxi Terminus MR7/ D1123 ( To (Destination) : Berg Street Rank – below East (KPC0028) Route : D1122, MR7, Moses Mabhida (Edendale), Langalibalele (Lo OUTBOUND From (Origin) : East Street Rank No.5 – below East (KPC0028) To (Destination) : Elandskop – Zondi Store Taxi Terminus MR &/D112 Route : Hoosen Haffejee (Berg), Masukwana (East), Boom, Pieterm MR7, D1122 ALTERNATIVE ROUTINGS None RESTRICTION None SPECIAL CONDITIONS None DISPUTES AGAINST MAFUNZE, MPUMUZA, INADI, INCWADI TAX	ngmarket), Retief, Hoosen Haffejee (Berg) 2 (KPV0023) aritz, Pine, Moses Mabhida (Edendale),
12.24	"ROUTE 19. From approved Taxi Rank in Durban to approved Taxi Rank in Nongor Forward Trip Route: From Crabbe Street Taxi Rank left into Osborne Street, into First Aver and join M4 proceed to N2 at Ballito, into and along N2 to R66, into an along R34, turn to R66 to Nongoma by passing Ulundi to Nongoma Ta Return Trip Route: From Nongoma Taxi Rank, turn into R66 by passing Ulundi, into and a Eshowe , into and along N2, join M4 at Ballito, proceed along M4 to Dr Umgeni Road, right into Leopold Street, right into Warwick Avenue, rig Umgeni Road, to Crabbe Street Taxi Rank.	ma nue / Stamfordhill Road into Argyle Road id along R66 by passing Eshowe, into and axi Rank and return. along R34, into and along R66 by passing urban, right into Argyle Road, left into

transport GAZETTE Department: LGKZNG44-2016-Transport OCT Province of KwaZulu-Natal **REGION: ALL** 12.25 ROUTE 4B. From approved Taxi Rank in Durban to approved Taxi Rank in Welkom direct and return Forward Trip Route: From Cartwright Flats Taxi Rank into and along Umgeni Road, right into and along Leopold Street into and along N3 to Harrismith, into and along N5 via Bethlehem, Senekal, into and along R70 via Ventersberg, into and along R73 via Virginia into and along Power Road to Constantia / Mothusi Road to Taxi Rank in Welkom and return. Return Trip Route: From Welkom Taxi Rank into Constantia / Mothusi Road, into and along Power Road, into and along R73 via Virginia, into and along R70 via Ventersberg, into and along N5 via Senekal and Bethlehem, into Harrismith, into and along N3 to Durban, into Old Dutch Road, Alice Street, left into Albert Street, into Cartwright Flats Taxi Rank. Alternatively via Pinetown on return trips to Durban (Drop passengers only): From Welkom...to N3 into and along M13 to Pinetown into and along Old Main Road right into Crompton Street to M13, join N3 at Paradise Valley into and along N3 to Durban into Old Dutch Road, Alice Street to Cartwright Flats Taxi Rank. No passengers to be picked up in Pinetown. NB: RETURN JOURNEY The return trip is the forward trip in reverse save and except where one way streets in city areas do not allow this whereupon the route shall be as close as possible to that of the forward trip and as prescribed by the relevant Local Authority.

			transport Department: Transport Province of KwaZulu-Natal		GAZETTE LGKZNG44-2016- OCT REGION: ALL
1)	An	plication I	Number: APP0082127	2)	Gazette Number: LGKZNG44-2016-OCT
3)	Ap ID	plicant: F NO. 62030	NGEMA	4)	Applicant Address: P O BOX 74 CATORIDGE 3680
5)	) Existing Licence Holder: BJ NGEMA ID NO. 6407215227084			6)	Existing Licence Holder Address: P.O. BOX 14022 PIETERMARITZBURG PIETERMARITZBURG KWA-ZULU NATAL 3201
7)	Ту	pe of appl	cation: DECEASED TRANSFER	8)	Operating Licence Number: LKNKZN0120197
9)	Ve	hicle Type	: NOT AVAILABLE	10)	1 X 13 (SEATED) + 0 (STANDING)
11)	11) Region: UMGUNGUNDLOVU				
	<ul> <li>ROUTE 1 CATO RIDGE TO PIETERMARITZBURG From Cato Ridge Taxi Rank turn right into N3 turn left into R603 pick up and drop turn right to Umlaas Road into N3 turn left to Alen Paton Avenue drop off only enter Chief Albert Luthuli turn right into Langa Libalele Street,turn left Retief Street,turn left to Pietermaritz,turn right to Boshoff Street,turn right Hoseenhaffejjee Street turn left Hoosen Haffejee terminal No.1 Taxi Rank.</li> <li>OUTBOUND From Taxi Rank into Haffwjee street,turn right Masukwana Road,turn left to Old Main Road,turn right into N3,turn left R103,and turn left to Cato Ridge Taxi rank.</li> </ul>				
12.2	2 ROUTE 2 NTUKUSWENI TO CATO RIDGE From Ntukusweni Rank (KwaNyoni) to Sihonqane Dive pass St Julius School,turn left Mashayibobu Road to kwaJabula Lion Park Road return to Sihonqane Drive,turn right to Makhanda Road,turn right to Maqatha Road (Siweni)and return left to Mzomunye Road,turn left to Sihonqane Drive,turn left to Makati Road Nconcosi Pick Up and Drop,turn left to Sihonqane Drive,turn left into Vonono Road,tuen right into Sihonqane Road,turn right into Manqini Road,turn right to M52,turn right pick up and drop R103,turn right into Cato Ridge Taxi Direct and return.				
12.3	3 ROUTE 3 NTUKUSWENI TO PIETERMARITZBURG From Ntukukusweni Rank(kwaNyoni) to Sihonqane Drive pass St Julius School,turn left Mashayibomvu Road to kwaJabula Lion Park Road return to Sihonqane Drive,turn right to Makhanda Road,turn right to Manqatha Road (Siweni) and return left to Mzomunye Road,turn left to Sihonqane Drivd,turn left into Makati road Nconcosi pick up and drop,turn left to Sihonqane Drive,turn left into Vonon Vonon Road,turn right to M52,turn right pick up and drop R103,turn right into N3 turn left into R603 pick up and drop turn right to Umlaas Road into N3 turn left to Alen Paton Avenue drop off only enter Chief Albert Luthuli turn right into Langa Libalele Street,turn left Hoosen haffejjee terminal No.1 Taxi Rank direct and return.				



## transport

Department: Transport **Province of KwaZulu-Natal** 



REGION: ALL

	REGION: ALL
12.4	ROUTE 4 UMSUNDUZI TO PIETERMARITZBURG From uMsunduzi(kwaximba) Taxi Rank right into M54 pass Emkhathini Primary School,turn left to Muthi Road (Mvweni)return to M54 pick and drop,turn left cross the Bridge (uMngeni)Etheku Store,turn back to D1004,turn right into M54 until kwaXimba Taxi Rank.From kwaximba Taxi Rank join M52(Magayisa Road)pick and drop,turn right to Eddie Hagan drive,turn right R103,turn right into N3 turn left into R603 pick up and drop turn right to Umlaad Road into N3 turn left Alen Paton Avenue drop off Only enter Chief Albert Luthuli turn right into Langa Libalele street,turn left Retief Street,turn lft to Pietermaritz,turn right to Boshoff street,turn right Hoseen Haffejee Terminal No.1 taxi Rank direct and return.
	(ii)From uMsunduzi (kwaXimba) Taxi Rank,turn right to M52 enter the pick point No.3(kwaMdluli),turn left Nagle Dam Road (M52)pass No.8,No.7,No.6,No.5,No.4,No.3,No.2,No.1 pick up and drop,turnright to Mbava & Nagle Dam pick up drop and turn back into M52 to enter the Pick point No.3 (kwaMdluli),turn right cross the Bridge strictly no pick up until R103 pick up and drop,turn right into N3 turn left to Alen Paton Avenue drop off only enter Chief Albert Luthuli turn right into Langa Libalelel Street,turn left Retief Street,turn left to Pietermaritz,turn right to Boshoff Street,turn rihgt Hoseen Haffejee street,turn left Hoosen Haffejee Terminal No.1 Taxi Rank direct and return.
	(iii)From uMsunduzi (kwaXimba) Taxi Rank,turn right to M54 enter Isithumba pick point No.1 pass Isithumba touism,pass iNtongela School (Isikhelekehle)join R103 pass Inchanga no pick up,enter radhor,R103 pick up and drop turn right into N3 turn left into R603 pick up and drop turn right to Umlaas Road into N3 turn left to Alen Paton Avenue drop off only enter Chief Albert Luthuli turn right into Langa Libalele Street,turn left Retief Street,turn left to Pietermaritz,turn right to Boshoff street,turn right Hosseen Haffejjee Street,turn left Hoosen Haffejee Terminal No.1 Taxi rank direct and return.
12.5	ROUTE 5 MSUNDUZI TO CATO RIDGE From uMsunduzi (kwaXimba) Taxi Rank right into M54 pass Emkhambathini Primary School,turn left to Muthi Road (Mvweni) return to M54 pick and drop,turn left cross the Bridge(uMngeni) until Etheku Store,turn back to D1004,turn right into M54 until kwaXimba Taxi rank.From kwaXimba Taxi Rank join M52(Magayisa Road) pick and drop,turn right to Eddie Hagan Drive,turn right R103,turn right into Cato Ridge Taxi Rank direct and return.
12.6	ROUTE 6 MSUNDUZI TO CAMPERDOWN from uMsunduzi (kwaXimba) Taxi Rank right into M54 pass Emkhambathini Primary Shool,turn left to Muthi Road (Mvweni) return to M54 pick and drop,turn left cross the Bridge (uMngeni) until Etheku Store,turn ack to D1004,turn right into M54 until kwaXimba Taxi Rank.From KwaXimba Taxi Rank join M52(Magayisa Road) pick and drop,turn right to Eddie Hagan Drive,turn right R103,turn right into N3 turn left into R603,turn right into R603 into Camperdown Taxi Rankdirect and return.
12.7	ROUTE 7 NTUKUSWENI TO PINETOWN From ntukusweni Rank (kwaNyoni) to Sihonqane Drive pass St Julius School,turn left Mashayibovu Road to kwaJabula Lion Road return to Sihonqane Drive,turn right to Makhanda Road,turn right to Maqatha Road (Siweni) and return left to Mzomunye Road,turn left to Sihonqane,turn left to Makati Road Nconcosi pick up and drop,turn left to Sihonqane Drive,turn left into Vonono Road,turn right to M52,turn left pick up and drop R103,turn left into N3,turn left into M13,turn left into Stanfield Road,turn right into Moodley street,enter Taxi Rank in Pinetown,direct and return.
12.8	ROUTE 8 MSUNDUZI TO DURBAN From uMsunduzi(kwaXimba) Taxi Rank right into M54 pass Emkhathini Primary School,turn left to Muthi Road (Mvweni) return to M54 pick and drop,turn left cross the Brodge(uMngeni) until eTheku Store,turn back to D1004,turn right into into M54 until kwaXImba Taxi Rank.From kwaXimba Taxi Rank join M52 (Magayisa Road) pick and drop,turn right to Eddie Hagan Drive,turn left R103,turn left into N3,turn left into Marry Road,turn left into West Street,turn left to Brook Street enter the Rank in Theatre Street.
	OUTBOUND From Theatre Streer,turn left into West Street,turn right into Pine Street enter into N3,turn right into R103,turn right into Eddie Hagan Drive,turn left into Magayisa Road enter Taxi Rank in Msunduzi Taxi Rank(kwaXimba).



## transport

Department: Transport Province of KwaZulu-Natal

## GAZETTE LGKZNG44-2016-

ОСТ **REGION: ALL** 

## 12.9 ROUTE 9

MSUNDUZI TO HAMMERSDALE

From uMsunduzi (kwaXimba) Taxi Rank right into M54 pass Emkhathini Primary School,turn left to Muthi Road (Mvweni return to M54 pick and drop,turn left cross the Bridge (uMngeni) until eTheku store,turn back to D1004,turn right into M54 until kwaXimba Taxi Rank join M52 (Magayisa Road) pick and drop,turn right to Eddie Hagan Drive,turn lft R103,enter M50,turn left into N50 via Magaba shopping centre,return N50,turn right M50,turn rightKelly Road enter Taxi Rank in Hammarsdale,direct and return

			transport Department: Transport Province of KwaZulu-Natal			GAZETTE LGKZNG44-2016- OCT REGION: ALL
1)	Ар	plication N	lumber: APP0082129	2)	Gazette Number: LGk	ZNG44-2016-OCT
3)	ID As	<b>NO</b> . 76031	KWA-MASHU TAXI OWNERS	4)	Applicant Address: P459 IMBIZA ROAD KWAMASHU 4360	
5)		isting Lice NO. 44102	nce Holder: CHRISTOPHER NGWENYA 85373087	6)	Existing Licence Hold 41 SOLLY CRESCENT 48 SUMMER SANDS NORTH BEACH 4001	
7)	Ту	pe of appli	cation: DECEASED TRANSFER	8)	Operating Licence Nu LGKZN1403000026	ımber:
9)	Ve	hicle Type	: MINIBUS	10)	1 X 15 (SEATED) + 0 (	STANDING)
11)	Re	gion: GRE	ATER NORTH			
12.1		into Sheps	ashu to Pinetown Malandela Road, Inanda Ro tone Road, into Beviss Road, right into Old M proceed to the Taxi Rank in Hill Street.			
12.2	2 Route 1.A Kwa-Mashu Township to Durban Inwards: From Kwa-Mashu taxi Rank to Durban Kwa-Mashu Taxi Rank, into Malandela Road, into Inanda Road, into Inanda Highway, right into N2, into Western Freeway (N3) along the Western Freeway (N3), left into Berea Road North, into Old Dutch Road, Alice Street, right into Grey Street, left into Commercial, left into Field Street to Soldier's Way Taxi Rank. ALTERNATIVELY: From Commercial Road, right into Gardner Street, right into Pine Street to Western Freeway. Outwards: From Durban back to Kwa-Mashu From Soldier's Way Taxi Rank, to Field Street, left into Leopold Street, to Canongate Road, into Western Freeway (N3), into N2, Inanda Road Off-ramp, Inanda Highway, Malandela Road.					
12.3	<ul> <li>Route 8.A Kwa-Mashu Taxi Rank to B &amp; D Routes</li> <li>From Kwa-Mashu B Rank to Kwa-Mashu Taxi Rank (Umsunduzi Road) into Amanzimtoti Road, Ububane Road, left into Isihlabelelo Road, left into Sikhindi Road, left into Giya Road, right into Phephelo Road, right into Mqhino Road, right into Thabatha Road, right into Sikhindi Road and back to Isihlabelelo Road, via Umbando Road, into Sigwegwe Road, into Umsunduzi Road to Kwa-Mashu Taxi Rank (Umsunduzi Rank) and back with the same route to C,B &amp; D.</li> </ul>					

	Depa Trans	artment: sport ince of KwaZulu-Natal		GAZETTE LGKZNG44-2016- OCT REGION: ALL
12.4	Route 2.A From KwaMashu	J Sections C, D, & B, K & J and	L & M to Durban 2.1 C, D & B:	
	Road, into Inand (N3), left to Bere Field to Soldier's ALTERNATIVEL ALTERNATIVEL 2.2 K & J Nkonjane Road, left into Mkhiwar into Indanda Hig to Berea Road N to Soldier's Way ALTERNATIVEL 2.3. L & M: Bhejane Road, r into Malandela F along to Westerr into Commercial ALTERNATIVEL ALTERNATIVEL ALTERNATIVEL ALTERNATIVEL ALTERNATIVEL ALTERNATIVEL ALTERNATIVEL Road, into Mkhw Inanda Road, int Freeway (N3), left	la Road, into Inanda Highway, r ha Road North, Old Dutch Road s Way Taxi Rank. .Y: From Commercial Road, rig Y: Malandela Road, M25, and left into Sigwaca Road, right in he Road, right into Nyala Road, hway, right into Na Into Wester Taxi Rank. .Y: From Commercial Road, rig .Y: Malandela Road, M25, and ight into Hlobane Road, left into Road, into Inanda Road, into Ina h Freeway (N3), left to Berea R , left into Field Street, to Soldiei .Y: Nalandela Road, M25, and .Y:Nyala Road, left into Phithi, i vanazi Road, left into Makhathir toInanda Highway, right into N2 eft to Berea Road North, into Ol- into Field Street, to Soldier's W	nt into Gardner Street, right into Pine N2, into Western Freeway (N3). nto Mdoni Road, Nyala, into Mbondw i Road, left into Mlangeni Road, left i into Western Freeway (N3) East Bou d Dutch Road, Alice Street, right into	N3) along Western Freeway eft into Commercial, left into eet into Western Freeway. e Road, left into Mcaka Road, ndela Road, Inanda Road, Western Freeway (N3), left to Commercial, left into Field, Street to Western Freeway. eft into Ntombela Road, right Freeway (N3) East Bound, et, right into Grey Street, left Street to Western Freeway. e Road, right into Sibisi nto Ntombela Road into und, along to Western Grey Street, left into
12.5	return. Along Malandela right into Bhunge Along Malandela Road and proce From the Rank Road, right into t	a Road, left into Bhejane Road, ezi Road, right into Ntuzuma Ac a Road, left into Bhejane Road, ed to Crossroads Taxi Rank. at Kwa-Mashu Station along an	roved Taxi Rank in Pinetown via Best along Bhejane Road, left into Sibisi F cess, right into M25 on- ramp and pro right into Zulu Road, left into Ntombe y of the routes above into and along M19, into St. John Avenue, right into oceed to the Taxi Rank.	Road, right into Nyala Road, oceed to Bester's Taxi Rank. la Road, left into Malandela Malandela Road, into Inanda
12.6	Along Malandela	a Road, right into M25, left into r reland Street, right into Wick Str	proved Taxi Rank in Stanger via Veru he N2, along the N2 left into M41, alo eet, right into R102, proceed along R	ong the M41 right into Wick
12.7	Kwa-Mashu Stat left into R102, al Street, left into R Road, into Ntuzu	ong R102, right into Wicks Stre R102, along R102, right into Nor	Hunslet Road, right into Aberdare Dri et, left into Ireland Street, right into M thern Drive, right into Phoenix Highw ngezi Road, left into Nyala, right into I ation.	loss Street right into Wicks ay, right into Industrial Park

X		transport Department: Transport Province of KwaZulu-N	atal	GAZETTE LGKZNG44-2016- OCT REGION: ALL
12.8	Route 7.A Kwa-Mash	u Taxi Rank to Point		NEGION. ALL
			alandela Road, into M25 into Nor d, into Point Road, direct and ret	th Coast Road, into Umgeni Road, left into urn.
				et, into Argyle Road, into Umgeni Road, into
12.9	Route 9.A Crossroad	s Taxi Rank to Kwa-Mash	u Station via C & D	
				ubane Road, right into Sigwegwe Road, left ad and return back along the same route.
	Zulu Road	, left into Luthuli Road, rig		Road, right into Ntombela Road, right into Hlobani Road, left into Bhejane Road into route.
12.10	Route 10./ Kwa-Mash	A nu Taxi Rank to L & M (Wi	thin Township)	
	Kwa-Mash into Ndlon		l via Malandela Road, left into Bh	iejane Road, right into Hlobane Road, left o Ntombela Road into Malandela Road
	From Kwa Road, righ		làndela Road left into Bhejane R 9 Bungezi Road, right into Ntuzur	oad, left into Nyala Road left into Mpukane na Acess Road, right into M25, into Bester
	From Kwa			jane Road, left into Sibisi Road, right into I, to Bester Rank and return along the same
	Kwa-Mash		a Road, into Bhejane Road, left i ve Road, left into Phithi Road, dir	into Nyala Road, into Mbondwe road, right rect and return.
	From Kwa Drive, left		alandela Road, into Bhejane Roa	d, left into Nyala Road, into Undiyazana athinta Drive, left into Ibohlololo Drive, and
	From Kwa Mpangele	Mashu Taxi Rank to K & J -Mashu Taxi Rank into Ma Road, left into Phothwe R nto Malandela Road, and	alandela Road, right into Mkhiwa load, left into Qophamuthi Road,	ne Road, left into Mcaka Road, right into left into Sagwaca Road, right into Nkonjane

No.		transport Department: Transport Province of KwaZulu-Natal		GAZETTE LGKZNG44-2016- OCT REGION: ALL
1)	Application N	umber: APP0082133	2)	Gazette Number: LGKZNG44-2016-OCT
3)	LTD ID NO. 201114	X-TREME PROJECTS AND TRADING (PTY) 4819607 NOT AVAILABLE	4)	Applicant Address: P O BOX 401 HLUHLUWE 3960
5)	Existing Lice ID NO. NOT A	nce Holder: NOT APPLICABLE PPLICABLE	6)	Existing Licence Holder Address: NOT APPLICABLE
7)	Type of appli	cation: NEW OPERATING LICENCE	8)	Operating Licence Number: NOTAVAILABLE
9)	Vehicle Type:	OTHER	10)	1 X 0 (SEATED)
11)	Region: ZULL	JLAND		
12.1	FROM FAL			ARRANGED PICK UP POINTS TO PRE- NCE OF KWAZULU NATAL AND RETURN OR

	Dep Trar	ansport artment: isport vince of KwaZulu-Natal			GAZETTE LGKZNG44-2016- OCT REGION: ALL
1)	Application Numb	er: APP0082134	2)	Gazette Number: LG	KZNG44-2016-OCT
3)	Applicant: NM ND ID NO. 880423546 Association: YELL ASSOCIATION		4)	Applicant Address: 43 LOWESTOFT AVE MONTCLAIR DURBAN 4004	NUE
5)	Existing Licence I ID NO. 480531528	<b>Holder:</b> MJ RADEBE 0089	6)	Existing Licence Hol 19 GALLINULE RD WOODHAVEN, DURE KWA ZULU NATAL 4004	
7)	Type of applicatio	n: NORMAL TRANSFER	8)	Operating Licence N LGKZN1303000174	umber:
9)	Vehicle Type: MIN	IBUS	10)	1 X 14 (SEATED) + 0	(STANDING)
11)					
	<ul> <li>12.1 CONDITIONS:"1. PASSENGERS MAY BE PICKED UP AND/OR SET DOWN ONLY AT DESIGNATED TAXI RANK OR TAXI STOP, WHICH SHALL EXCLUDE BUS STOPS.</li> <li>2. ON THE IN BOUND TRIP TO DURBAN, NO PASSENGERS MAY BE PICKED UP EN ROUTE FROM ENTERING SOUTH COAST ROAD, UNTIL REACHING THE ALICE STREET TAXI RANK.</li> <li>3. ON THE RETURN TRIP TO YELLOWWOOD PARK, NO PASSENGERS MAY BE SET DOWN UNTIL LEAVING SOUTH COAST ROAD.</li> <li>4. ENTRY OR RANKING ON PRIVATE PROPERTY IS NOT PERMITTED WITHOUT WRITTEN PERMISSION OF THE LANDLORD, A COPY OF WHICH MUST BE SUPPLIED TO THE BOARD.</li> <li>5. WITHOUT HAVING ENTERED INTO AN AGREEMENT WITH OTHER OPERATORS ON A COMMON ROUTE, AS CONTEMPLATED BY SECTION 88(2)(B) OF ACT 22 OF 2000, THE PICKING UP OR SETTING DOWN OF PASSENGERS ON SUCH ROUTE IS NOT PERMITTED. A COPY OF SUCH AGREEMENT MUST BE SUPPLIED TO THE BOARD.</li> <li>6. AT RANKS, WHETHER ON STREET OR OFF STREET, ONLY THE TAXIS THAT CAN BE ACCOMODATED IN THE DEMARCATED AREA MAY OCCUPY THE RANK, EXCESS VEHICLES MUST HOLD ELSEWHERE AT DESIGNATED HOLDING AREAS.</li> <li>7. RANK PERMITS OR LETTERS OF AUTHORITY MUST BE PRODUCED IN RESPECT OF ALL RANKS IN MUNICIPAL AREAS, IN PARTICULAR MAJOR TOWNS AND CITIES.</li> <li>8. THE ALLOCATION OF ANY ROUTE OR PORTION OF A ROUTE IS SUBJECT TO THE CONDITION THAT IT HAS BEEN APPROVED AND ALLOCATED IN GOOD FAITH AND THAT SUCH ROUTE WILL BE INVALID SHOULD IT TRANSPIRE THAT THE ROUTE OR PORTION THEREOF WILL, OR HAS CAUSED CONFLICT DUE TO IT HE BOARD FOR CORRECTION.</li> <li>Imbali 13 &amp; 15 Pietermaritzburg.22069J2068T00052428,KZNBRCPMB0000234,</li> <li>PHASE 1 "INBOUND: From (Origin): Skuthuleni Road Terminus (KPE0195) To (Destination): Slatter Street Taxi TERMINI (KPE0195) ROUTE: Pietermaritz, Pine, Moses Mabhida (Edendale), Langalibalele (Longmarket), Retief, Pietermaritz, Slatter OUTBOUND: From (Origin): Slatter Street Taxi TERMINI (KPC0023) ROUTE: E NORTH CONTRIP.</li> <li>9. Sutherland, Moses Mabhida (Edendale), Sutherland, F.J. Sithole, Willowfontein, F.J. Sithole, SWILDENDATE ROUTINGS OUTB</li></ul>				

		<b>transport</b> Department: Transport Province of KwaZulu-Natal	GAZETTE LGKZNG44-2016- OCT REGION: ALL
12.2		ED ROUTES WOOD PARK TAXI ASSOCIATION	
	1. FORW	ARD JOURNEY : YELLOWWOOD PARK TO DURBAN	
	Kenyon H Bale Aven Chapman Road, into	Pelican Place Yellowwood Park , turn left into Curlew Crescent, right into Kowden Road, right into Ternway Avenue, into Linnet Road, right into Kenycoue, right into Verity Avenue, into Langton Road , right into Wingate Road, i Drive, right into Blamey Road, left into South Coast Road , left into Edwin S O Umbilo Road, right into Berea Road, left into Warwick Avenue, right into A Rank on Alice Street and return as per route 3.	on Howden Road, left into nto Wood Road, into Roland Swales Drive, into Sarina
	Walnut Ro	the same route as above, into Alice Street, right into Soldiers Way, left into bad, right into Pine Street, and proceed to the taxi stop, along Pine Street, r Street and proceed to the Taxi Rank on Alice Street and return as per rout	ight into Russell Street, Right
	into Halifa Coast Roa	the same route as above, into Kenyon Howden Road, right into Radcliff, ri x Road, left into Leicester Road, into Roland Chapman Drive, right into Bla ad, into Edwin Swales Drive, into Sarnia Road, into Umbilo Road, right into Avenue, right into Alice Street and proceed to the taxi rank on Alice Street a	mey Road, left into South Berea Road, left into
	righ Wal	ng the same route as in (1.3)above, into Berea Road, left into Warwick Ave t into Alice Street, into Soldiers' Way, left into Commercial Road, right into Inut Road, right into Pine Street, into taxi stop, along Pine Street, right into treet, right into Alice Street, and proceed to the Taxi Rank on Alice Street.	nue,
	Aliw	ng any of routes1.2 to 1.3 above, into Berea Road, into West Street, left into al Street, left into Pine Street, into Pine Street Taxi Stop, along Pine Street, t into Russell Street, right into Alice Street and proceed to the taxi rank in A et.	
	Luth	ng any of the routes 1.1 to 1.3 above, into Blamey Road, into Inkosi Albert huli Freeway (M4), right into West Street, left into Aliwal Street, left into Pine eet, into Pine Street Taxi Stop, along Pine Street, right into Alice Street and ceed to the taxi rank in Alice Street.	
	1.3.		

		transport Department: Transport Province of KwaZulu-Natal	GAZETTE LGKZNG44-2016- OCT REGION: ALL
12.3	2.1. From into K into A into M Trent 3.0. RETL PARK : 3.1. From	OWWOOD PARK TO CLAIRWOOD (TRENT ROAD) TAX Pelican Place, turn left into Curlew Crescent, right into Ki enyon Howden Road, right into Radcliff Road, right into G lamein Avenue, right into Norwich Crescent, right into Ath- lontclair Road, right into Blamey Road, left into South Coa Road and proceed to the Taxi Rank on Trent Road and re IRN JOURNEY : CLAIRWOOD (TRENT ROAD) TO YELL Trent Road Taxi Rank, right into South Coast Road, right od Park taxi rank along any of the forward routes in	ngfisher Road, right lanville Road, left erstone Place, left st Road, left into eturn as per route 4. OWWOOD

			transport Department: Transport Province of KwaZulu-Natal		GAZETTE LGKZNG44-2016- OCT REGION: ALL	
1)	Ар	plication N	lumber: APP0082141	2)	Gazette Number: LGKZNG44-2016-OCT	
3)	ID	NO. 79083 sociation:	S NGCOBO 00373088 MANDINI-SUNDUMBILI AND TUGELA TAXI	4)	Applicant Address: P O BOX 4832 SUNDUMBILI 4491	
5)	Existing Licence Holder: BS NGCOBO ID NO. 5411155251089		6)	Existing Licence Holder Address: 4493 SUNDUMBILI MANDINI KWAZULU-NATAL KWA-ZULU NATAL 4491		
7)	Ту	pe of appli	cation: DECEASED TRANSFER	8)	Operating Licence Number: LKNKZN0115269	
9)	Ve	hicle Type	: NOT AVAILABLE	10)	1 X 16 (SEATED) + 0 (STANDING)	
11)	Re	gion: ILEM	IBE			
12.1		EXISTING	AUTHORITY IN THE CURRENT ROUTE NE	TWOF	RK	
		ROUTE: 3				
		From Man becoming Reverse R		and th	hen turn left into Melmoth Taxi Rank.	
			noth Taxi Rank turn right into Victoria Street ar to the starting point using the same forward re		into Piet Retief Street becoming R66 proceed along	
12.2	:	ROUTE: 4				
	Mandini Taxi Rank to Ulundi Taxi Rank. From Mandini Taxi Rank use the outward routes as stated in route 2 above then along R66/ R34 becoming R66 which changes into King Dinizulu Highway in Ulundi turn right into Princess Magogo Street then left into Ulundi Taxi Rank					
		Reverse Route. From Ulundi Taxi Rank turn right into Princess Magogo Street then left into King Dinizulu Highway becoming R66 then drive backwards along the same forward route.				

X		transport Department: Transport Province of KwaZulu-Nata		GAZETTE LGKZNG44-2016- OCT REGION: ALL
12.3	ROUTE: 2			
	From Man also chang proceed al	ges into Road No.P265, proce	bad No.P459 becoming White S ed along and turn left and join F Io.P323 becoming John Ross F	R102.Turn left and
		dini Taxi Rank turn right into I	Road No.459 turn left into Road e along as stated above to the f	
	and proce	g Road No.258 and turn left ir ed along R66 then left turn int Drive and left into Osborne Ro	nto N2 Free Way then left into R o Kangela Road and left turn in pad then right into a road which	to Mangosuthu
	then drive right into N	owe Taxi Rank turn left into M backwards using the same for	rward route or from John Ross	oss Highway becoming Road No.P323 and Highway proceed into Osborne Road, then right into R66 and drive backwards using
12.4	EXISTING	AUTHORITY IN THE CURR	ENT ROUTE NETWORK	
	ROUTE: 6			
	From Man and procee No.P237/ I Inkosi Mtu Reverse R From Mtub	ed along N2 Free Way. Drive R618 proceed along then turr Ibatuba Road then proceed s loute.	d routes mentioned in route 2 a along N2 and after passing Kwa left into Riverview Road and th traight to the taxi rank. Inkosi Mtubatuba Road the turn	bove then along Road No. 258 turn left Msane Township turn right into Road en right into Inyathi Road right again into left into Inyathi Road
12.5	ROUTE: 5			
	From Man becoming	King Dinizulu Highway in Ulu	nk. ds routes as stated in route 2 a ndi which changes back to R66 ute turn left into Nongoma Taxi	after passing Ulundi,
	Reverse R From Nong route.		R66 then proceed straight to th	ne starting point using the same forward

X		transport Department: Transport Province of KwaZulu-Natal	GAZETTE LGKZNG44-2016- OCT REGION: ALL
12.6	ROUTE: 7		
	From Man drive along towards R then left ar	axi Rank to Empangeni Taxi Rank. dini Taxi Rank either drive along Road No.P459 then join Road No.258 towa g Road No.P459 becoming White Street at Isithebe and proceed along as do 102,at Empangeni R102 becomes Grantham Highway then turn right toward ad drive along Tanner Road then right into a drive-way which leads to Empa nto a Long Distance Taxi Rank.	etailed above in route 2 ds Fourth Avenue Circle
		oute. angeni Taxi Rank join Tanner Road then turn left and drive into Fourth Aver 2, use the same forward route to drive back to the starting point.	nue Circle and proceed
12.7	ROUTE: 9		
	EXISTING	AUTHORITY IN THE CURRENT ROUTE NETWORK	
	From Man	axi Rank to Stanger Taxi Rank. dini Taxi Rank make use of outward routes as detailed in route 1 above the edale Beach in Stanger turn right into Link Street and right again joining Ba axi Rank.	
	Reverse R From Stan	oute. ger Taxi Rank drive backwards using the same forward route.	
12.8	ROUTE: 8		
	EXISTING	AUTHORITY IN THE CURRENT ROUTE NETWORK	
	From Man	axi Rank to Mkuze Taxi Rank. dini Taxi Rank make use of outwards routes as detailed in routes 8 & 9 abo ong as stated in route 14 above and arrive at Mkuze Taxi Rank.	ve, then along R102



	transport Department: Transport Province of KwaZulu-Natal		GAZETTE LGKZNG44-2016- OCT REGION: ALL	
1)	Application Number: APP0082144	2)	Gazette Number: LGKZNG44-2016-OCT	
3)	Applicant: MS MHLONGO ID NO. 7512225652087 Association: MANDINI-SUNDUMBILI AND TUGELA TAXI O.A	4)	Applicant Address: P O BOX 3863 NOYAKA AREA SUNDUMBILI 4491	
5)	Existing Licence Holder: S MHLONGO ID NO. 5003280269084	6)	Existing Licence Holder Address: P.O.BOX 3863 MANDENI KWA-ZULU NATAL 4490	
7)	Type of application: NORMAL TRANSFER	8)	Operating Licence Number: LGKZN0903000135	
9)	Vehicle Type: MINIBUS	10)	1 X 15 (SEATED) + 0 (STANDING)	
11)	Region: ILEMBE			
	Mandini Taxi Rank to Nongoma Taxi Rank. From Mandini Taxi Rank use the outwards routes as stated in route 2 above then along R66 Becoming King Dinizulu Highway in Ulundi which changes back to R66 after passing Ulundi, Then in Nongoma still along the same route turn left into Nongoma Taxi Rank. Reverse Route. From Nongoma Taxi Rank turn right into R66 then proceed straight to the starting point using the same forward route.			
12.2	<ul> <li>ROUTE: 7 Mandini Taxi Rank to Empangeni Taxi Rank. From Mandini Taxi Rank either drive along Road No.P459 then join Road No.258 towards R102 northwards or drive along Road No.P459 becoming White Street at Isithebe and proceed along as detailed above in route 2 towards R102,at Empangeni R102 becomes Grantham Highway then turn right towards Fourth Avenue Circle then left and drive along Tanner Road then right into a drive-way which leads to Empangeni Taxi Rank A and finally left into a Long Distance Taxi Rank. Reverse Route.</li> <li>From Empangeni Taxi Rank join Tanner Road then turn left and drive into Fourth Avenue Circle and proceed along R102, use the same forward route to drive back to the starting point.</li> </ul>			
12.3	ROUTE: 9 EXISTING AUTHORITY IN THE CURRENT ROUTE NETWORK Mandini Taxi Rank to Stanger Taxi Rank. From Mandini Taxi Rank make use of outward routes as detailed in route 1 above then at an intersection of R102 and Blythedale Beach in Stanger turn right into Link Street and right again joining Balcomb Street then left into Stanger Taxi Rank. Reverse Route. From Stanger Taxi Rank drive backwards using the same forward route.			

	Eventson for the second	GAZETTE LGKZNG44-2016- OCT REGION: ALL
12.4	APPROVED ROUTES MANDINI, SUNDUMBILI & TUGELA TAXI OWNERS ASSOCIA EXISTING AUTHORITY IN THE CURRENT ROUTE NETWORK ROUTE: 1 Mandini Taxi Rank to Durban. From Mandini Taxi Rank proceed along an outward road from th along then turn left into Road No.258 then proceed onto an on ra Stanger turn left into Blythedale Beach drive along R74 and the Freeway and turn left at Umhlanga into M41 left into M4, then pr right into M17W Argyle Road then left into R102 Umgeni Road. then left Market Road and then join Williams Road. Turn right int Right into Alice Street and then left into Albert Street and park of Alternative Route: From Mandini Taxi Rank proceed as stated above in route 1.Alo along and at E.B. Cloete Junction turn left into N3 towards East then right into Market Road proceed along and drop off passeng Road and turn right into Smit Street and proceed as stated above Reverse Route: From Teacher's Centre Taxi Rank either right into Umgeni Road Road then proceed straight into N3 Freeway and drive backward or drive along Umgeni Road then proceed as stated in the forward	A ter rank then turn right into Road No.P459, drive amp to R102, turn left southwards along R102.At n join into N2 Freeway. Proceed along N2 oceed towards the city centre along M4 and turn Proceed along and turn right into Leopold Street to Smith Street then right into Warwick Avenue. In the right into the Teacher's Centre Taxi Rank. Ing Road No.258 turn right into N2 Freeway drive then join Old Dutch Road becoming Alice Street lers at Berea Station then proceed along Williams e to the final destination.
12.5	EXISTING AUTHORITY IN THE CURRENT ROUTE NETWORK ROUTE: 3 Mandini Taxi Rank to Melmoth Taxi Rank. From Mandini Taxi Rank use the outward routes as stated in rou becoming Piet Retief Street turn right into Victoria Street and the Reverse Route. From Melmoth Taxi Rank turn right into Victoria Street and left in backwards to the starting point using the same forward route.	ute 2 above then along R66/ R34 Melmoth en turn left into Melmoth Taxi Rank.
12.6	ROUTE: 2 Mandini Taxi Rank to Eshowe Taxi Rank: From Mandini Taxi Rank turn left into Road No.P459 becoming V Also changes into Road No.P265, proceed along and turn left ar Proceed along R66, turn left into Road No.P323 becoming John Osborne Road and into a road which leads to Eshowe Taxi Rani Alternative Route: From Mandini Taxi Rank turn right into Road No.459 turn left into Straight and turn left into R102 then drive along as stated above Alternatively: Drive along Road No.258 and turn left into N2 Free Way then left And proceed along R66 then left turn into Kangela Road and left Buthelezi Drive and left into Osborne Road then right into a road Taxi Rank. Reverse Route: From Eshowe Taxi Rank turn left into Main Road then right into a then drive backwards using the same forward route or from Johr right into Mangosuthu Buthelezi Drive and right into Kangela Roat	nd join R102.Turn left and Ross Highway then right into k. o Road No. 258 proceed to the final destination. It into R66 Eshowe direction t turn in to Mangosuthu I which leads to Eshowe John Ross Highway becoming Road No.P323 and n Ross Highway proceed into Osborne Road, then

	transport Department: Transport Province of KwaZulu-Natal	GAZETTE LGKZNG44-2016- OCT REGION: ALL
12.7	EXISTING AUTHORITY IN THE CURRENT ROUTE NETWORK ROUTE: 6 Mandini Taxi Rank to Mtubatuba Taxi Rank. From Mandini Taxi Rank use the outward routes mentioned in route 2 above then a and proceed along N2 Free Way. Drive along N2 and after passing KwaMsane Tov No.P237/ R618 proceed along then turn left into Riverview Road and then right into Inkosi Mtubatuba Road then proceed straight to the taxi rank. Reverse Route. From Mtubatuba Taxi Rank drive along Inkosi Mtubatuba Road the turn left into Iny And then drive backwards using the same forward route.	wnship turn right into Road o Inyathi Road right again into
12.8	ROUTE: 8 EXISTING AUTHORITY IN THE CURRENT ROUTE NETWORK Mandini Taxi Rank to Mkuze Taxi Rank. From Mandini Taxi Rank make use of outwards routes as detailed in routes 8 & 9 a proceed along as stated in route 14 above and arrive at Mkuze Taxi Rank.	above, then along R102

			transport Department: Transport Province of KwaZulu-Natal			GAZETTE LGKZNG44-2016- OCT REGION: ALL
1)	Ар	plication N	Number: APP0082148	2)	Gazette Number: LG	KZNG44-2016-OCT
3)	ID As	NO. 68031	DURBAN LONG DISTANCE TAXI	4)	Applicant Address: P459 IMBIZA ROAD KWAMASHU 4360	
5)		isting Lice NO. 44102	nce Holder: CHRISTOPHER NGWENYA 85373087	6)	Existing Licence Hol 41 SOLLY CRESCEN 48 SUMMER SANDS NORTH BEACH 4001	
7)	Ту	pe of appli	cation: DECEASED TRANSFER	8)	Operating Licence No. LGKZN1303000060	umber:
9)	Ve	hicle Type	: MINIBUS	10)	1 X 15 (SEATED) + 0	(STANDING)
11)	Re	gion: DUR	BAN CENTRAL			
	<ul> <li>From approved Taxi Rank in Durban to approved Taxi Rank in Babanango direct and return</li> <li>Forward Trip</li> <li>Route:</li> <li>From Cartwright Flats Taxi Rank into Umgeni Road turn into Argyle Road and join M4 proceed to N2 at Ballito, into and along the N2 to R66, into and along R66, left into and along R68 to Taxi Rank at Babanango and return Return Trip</li> <li>Route:</li> <li>From Babanango Taxi Rank into and along R68, into and along R66, into N2, join M4 at Ballito; proceed along N to Durban, right into Argyle Road, left into Umgeni Road, right into Leopold Street, right into Warwick Avenue, right into Alice Street, left into Albert Street, to Cartwright Flats Taxi Rank.</li> </ul>				proceed to N2 at Ballito, at Babanango and return. at Ballito; proceed along M4	
12.2	2 ROUTE 15 From approved Taxi Rank in Durban to approved Taxi Rank in Eshowe direct and return Forward Trip Route: From Crabbe Street Taxi Rank, left into Osborne Street into First Avenue / Stamfordhill Road into Argyle Road join M4 proceed to N2 at Ballito, continue along N2 to R66, into and along R66, to Eshowe, into and along John Ross Highway, into Osborne Road to Eshowe Taxi Rank and return. Return Trip Route: From Eshowe Taxi Rank into Osborne Road, into and along John Ross Highway, into and along R66, into and along N2, join M4 at Ballito, proceed along M4 to Durban, right into Argyle Road, left into Umgeni Road, right into Leopold Street, right into Warwick Avenue, right into Alice Street, left into Albert Street, Umgeni Road to Crabbe Street Taxi Rank.			l Road into Argyle Road owe, into and along John and along R66, into and ito Umgeni Road, right into		
12.3		ROUTE 1 1. From approved Taxi Rank in Durban to Approved Taxi Rank in Dundee direct and return Forward trip Route: From Crabbe Street Taxi Rank, into Osborne Street, into First Avenue join Epsome Road, Umgeni Road into Leopold Street join N3 and proceed along N3 to R103 at Colenso, along R103 join N11 proceed to R692 to Dundee into and along R68 into Dundee and turn to Victoria Street Taxi Rank in Dundee and return. Return Trip Route: From Victoria Street Taxi Rank into and along R68, into and along R692, into and along N11, into and along R103, join N3 at Colenso, into and along N3 to Durban, Old Dutch Road, Alice Street, left into Albert Street, Umgeni Road to Crabbe Street Taxi Rank.				

	transport Department: Transport Province of KwaZulu-Natal	GAZETTE LGKZNG44-2016- OCT REGION: ALL
12.4	ROUTE3. From approved Taxi Rank in Durban to approved Taxi Rank In Richardsbay direct and return Forward Trip Route: From Crabbe Street Taxi Rank, into Osborne Street, into First Avenue M4 proceed to N2 at Ballito, into and along N2 to R34, into and along Bullion Road, into Kruger Rand Road to Richardsbay Taxi Rank and r Return Trip Route: From Richardsbay Taxi Rank, into Kruger Rand road, into and along B Highway), into and along N2, join M4 at Ballito, proceed along M4 to D Umgeni road, right into Leopold Street, right into Warwick avenue, righ Umgeni Road into Crabbe Street Taxi Rank.	R34 (John Ross Highway), into and along eturn. Bullion road, along R34 (John Ross Durban, right into Argyle Road, left into
12.5	ROUTE 5. From approved Taxi Ranks in Durban to approved Taxi Ranks in Hluh Forward Trip Route: From Crabbe Street Taxi Rank, into Osborne Street, into First Avenue M4 proceed to N2 at Ballito, into and along N2 to R22 at Hluhluwe into Hluluwe Taxi Rank and return. Return Trip Route: From Hluluwe Taxi Rank, into Main Road, into and along R22, into an M4 to Durban, right into Argyle Road, left into Umgeni Road, right into right into Alice Street, left into Albert Street, into Umgeni Road to Crab	e / Stamfordhill Road into Argyle Road join o and along R22, to Main Road Hluluwe, into d along N2, join M4 at Ballito; proceed along Leopold Street, right into Warwick Avenue,
12.6	ROUTE 6. From approved Taxi Ranks in Durban to approved Taxi Ranks in New Forward Trip Route: From Crabbe Street Taxi Rank, into Osborne Street, into First Avenue Street, into and along N3 and proceed to R103 at Colenso into and alo turn into Allen Street, into Kirkland Street, Voortrekker Street to Newca Return Trip Route: From Newcastle Taxi Rank into Voortrekker Street, into Kirkland Street and along R103, join N3 at Colenso, into and along N3 to Durban, into	e into Epsome Road and turn into Leopold ong R103, into and along N11 to Newcastle, astle Taxi Rank and return. et, into Allen Street, into and along N11, into
12.7	ROUTE 7. From approved Taxi Rank in Durban to approved Taxi Rank in Ladysr Forward Trip Route: From Crabbe Street Taxi Rank, into Osborne Street into First Avenue, Leopold Street join N3 and proceed along N3, from N3 onto R103 at C Queen Street to Ladysmith Taxi Rank and return. Return Trip Route: From Ladysmith Taxi Rank into Queen Street, into N11, into and along N3 to Durban, into Old Dutch Road, Alice Street, left into Albert Street	, join Epsome Road, Umgeni Road into Colenso join N11 into Ladysmith and turn at g R103, join N3 at Colenso, into and along

X		transport Department: Transport Province of KwaZulu-Na	tal	GAZETTE LGKZNG44-2016- OCT REGION: ALL
12.8	Forward T Route: From Crat M4 procee R102 to E Return Tri Route: From Emp passing G left into Ur Street, into Forward T Route: From Crat M4 procee R102, into Return Tri Route: From "B" F Gingindlov right into L	oved Taxi Rank in Durban rip obe Street Taxi Rank, into C do N2 at Ballito, into and mpangeni, left into and alor p angeni "A" Taxi Rank into a ingindlovu, into and along N ngeni Road, right into Leop o Umgeni Road to Crabbe S rip obe Street Taxi Rank, into C and along Tanner Road (E p Rank Empangeni Rail into a ru, into N2, join M4 at Ballito	to approved Taxi Ranks in Empangeni dire Osborne Street, into First Avenue / Stamfor along N2 to R66, into and along R66 by pa ing John Ross Highway to Empangeni "A" T and along John Ross Highway, right into R I2, join M4 at Ballito, proceed along M4 to old Street, right into Warwick Avenue, right Street taxi Rank. Osborne Street, into First Avenue / Stamfor along N2 to R66, into and along R66 by pa impangeni Rail), to "B" Rank Empangeni R ind along Tanner Road, into and along R10 o, proceed along M4 to Durban, right into A arwick Avenue, right into Alice Street, left in	rdhill Road into Argyle Road join assing Gingindlovu, into along Faxi Rank and return. 102, into and along R66 by Durban, right into Argyle Road, t into Alice Street, left into Albert rdhill Road into Argyle Road join assing Gingindlovu into and along tail and return. 02, into and along R66 by passing Argyle Road, into Umgeni Road,
12.9	Forward T Route: From Crab proceed to Melmoth T Return Tri Route: From Melr along M4 1	oved Taxi Ranks in Durban rip obe Street Taxi Rank, left in o N2 at Ballito, into and alon axi Rank and return. p noth Taxi Rank into Victoria to Durban, right into Argyle	to approved Taxi Rank in Melmoth direct a to Osborne, into First Avenue / Stamfordhi ig N2 to R66, into and along R66 to Melmo a Street, into and along R66, into and along Road, left into Umgeni Road, right into Leo o Albert Street, into Umgeni Road to Crabb	ill Road into Argyle Road join M4 oth, into and Victoria Street to g N2, join M4 at Ballito; proceed opold Street, right in to Warwick
12.10	Forward T Route: From Crat join M4 pro R34, right Return Tri Route: From Ulun by passing into Umge	oved Taxi Ranks in Durban rip obe Street Taxi Rank, into C oceed to N2 at Ballito, into a into and along R66 to Ulun p di Taxi Rank into Princess g Eshowe, into and along N	to approved Taxi Ranks in Mahlabathini d Osborne Street, into First Avenue / Stamfor and along N2 to R66, into and along R66 b di, into Princess Magogo Street to Ulundi T Mgogo Street, into and along R66, into and 2, join M4 at Ballito, proceed along M4 to D Street, right into Warwick Avenue, right into Street Taxi Rank.	rdhill Road into Argyle Road and by passing Eshowe, into and along Taxi Rank and return. d along R34, into and along R66 Durban, right into Argyle Road, left

	transport         Department:         Transport         Province of KwaZulu-Natal	GAZETTE LGKZNG44-2016- OCT REGION: ALL
12.11	ROUTE 2. From approved Taxi Rank in Durban to approved Taxi Rank in Kranskop of Forward Trip Route: From Cartwright Flats Taxi Rank into Umgeni Road turn into Argyle Road proceed along N2 into and along R74 by passing Stanger to Kranskop, rig Kranskop Taxi Rank and return. Return Trip Route: From Kranskop Taxi Rank, into Main Road, into and along R74 by passing Ballito; proceed along M4 to Durban, right into Argyle Road, left into Umge into Warwick Avenue, right into Alice Street, left into Albert Street to Cartw	and join M4 proceed to N2 at Ballito, ght into Main Road Kranskop to g Stanger, into and along N2, join M4 at eni Road, right into Leopold Street, right
12.12	ROUTE 10. From approved Taxi Rank in Durban to approved Taxi Rank in Mandini di Forward Trip Route: From Cartwright Flats Taxi Rank into Umgeni Road turn into Argyle Road into and along N2 until R245, into and along R245 via Darnall to R102, int into and along main road Mandini to Amatikulu ranking at the Mandini Tax Return Trip Route: From Mandini Taxi Rank into and along Main Road from Amatikulu, into F into and along R245, into N2, join M4 at Ballito, proceed along M4 to Durb Umgeni Road, right into Leopold Street, right into Warwick Avenue, right i Cartwright Flats Taxi Rank.	and join M4 proceed to N2 at Ballito, to and along R102 to R258 into Mandini, xi Rank and return. R258, into and along R102 via Darnall ban, right into Argyle Road, left into
12.13	ROUTE 13. From approved Taxi Ranks in Durban to approved Taxi Ranks in Manguz Forward Trip Route: From Cartwright Flats Taxi Rank into Umgeni Road turn into Argyle Road into and along N2, into and along R38, into and along R38 by passing Joz into Main Road Kwangwanase to Kwangwanse Taxi Rank and return. Return Trip Route: From Kwangwanase Taxi Rank into Main Road, into and along R22, into a along N2, join M4 at Ballito, proceed along M4 to Durban, right into Argyle Leopold Street, right into Warwick Avenue, right into Alice Street, left into Rank.	and join M4 proceed to N2 at Ballito, zini into and along R22 to Kwangwanase, and along R38 passing Jozini, into and e Street, left into Umgeni Road, right into
12.14	ROUTE 14. From approved Taxi Rank in Durban to approved Taxi Rank in Mtubatuba Forward Trip Route: From Crabbe Street Taxi Rank, left into Osborne Street into First Avenue join M4 proceed to N2 at Ballito, into and along N2 to Bhoboza Road (Mtu into and along Riverview Road, into and along John Ross Road, into and Rank and return. Return Trip Route: From Mtubatuba Taxi Rank, into and along Nyathi Road, into and along Ju Riverview Road, into and along Bhoboza Road, into and along N2, join M Durban, right into Argyle Road, left into Umgeni Road, right into Leopold S into Alice Street, left into Albert Street, Umgeni Road to Crabbe Street Tax	/ Stamfordhill Road into Argyle Road ubatuba) into and along Bhoboza Road, along Nyathi Road to Mtubatuba Taxi lohn Ross Road, into and along l4 at Ballito, proceed along M4 to Street, right into Warwick Avenue, right

	Image: Second system       Image: Second system         Image: Second	GAZETTE LGKZNG44-2016- OCT REGION: ALL
12.15	ROUTE 16 From approved Taxi Rank in Durban to approved Taxi Rank in Mkuze direct Forward Trip Route: From Cartwright Flats Taxi Rank into Umgeni Road turn into Argyle Road an into and along N2 right into Mkuze Main Road, into Eagle Avenue to Mkuze Return Trip Route: From Mkuze Taxi Rank into Eagle Avenue, into Main Road, into and along N M4 to Durban, right into Argyle Road, left into Umgeni Road, right into Leopor right into Alice Street, left into Albert Street to Cartwright Flats Taxi Rank.	nd join M4 proceed to N2 at Ballito, Taxi Rank and return. V2, join M4 at Ballito; proceed along
12.16	ROUTE 20. From approved Taxi Rank in Durban to approved Taxi Rank in Hlabisa direct Forward Trip Route: From Crabbe Street Taxi Rank left into Osborne Street, into First Avenue / S join M4 proceed to N2 at Ballito, into and along N2 to R618 at Mtubatuba, in Hlabisa and return. Return Trip Route: From Hlabisa Taxi Rank into and along R618, into and along N2, join M4 at right into Argyle Road, left into Umgeni Road, right into Leopold Street, right Street, left into Albert Street, Umgeni Road to Crabbe Street Taxi Rank.	Stamfordhill Road into Argyle Road to and along R618 to Taxi Rank at Ballito; proceed along M4 to Durban,
12.17	ROUTE 21. From approved Taxi Rank in Durban to approved Taxi Rank in Vryheid direct Forward Trip Route: From Crabbe Street Taxi Rank left into Osborne Street, into First Avenue, St N2 at Ballito into and along N2, to R66 via Gingindlovu into and along R34 v East on R34 join Stretch Street and turn at Bocret Street to Vryheid Taxi Ran Return Trip Route: From Vryheid Taxi Rank into Bocret Street, into Stretch Street, into R34 West into and along R66 via Gingindlovu, into and along N2, join M4 at Ballito, pro Argyle Road, left into Umgeni Road, right into Leopold Street, right into Warv left into Albert Street, Umgeni Road to Crabbe Street Taxi Rank. NB: RETURN JOURNEY The return trip is the forward trip in reverse save and except where one way whereupon the route shall be as close as possible to that of the forward trip is Local Authority.	tamfordhill Road join M4 proceed to ia Melmoth and continue to Vryheid nk and return. st, into and along R34 via Melmoth, oceed along M4 to Durban, right into wick Avenue, right into Alice Street, streets in city areas do not allow this

		<b>transport</b> Department: Transport <b>Province of KwaZulu-Natal</b>		GAZETTE LGKZNG44-2016- OCT REGION: ALL
12.18	ROUTE 11 From appi Forward T Route: From Cart to Harrisn Mc Cabe 3 Return Tri Route: From Fick R711 via F Street, left Alternative From Fick Crompton Street left	rincial Routes B. roved Taxi Rank in Durban to approve rip wright Flats taxi rank into and along U nith into and along R712, into and alo Street, into and along Toorn Street to p sburg Taxi Rank into and along Toorr Ficksburg, into and along R712 to Har into Albert Street, into Cartwright Fla ely via Pinetown on return trips to Dur sburg Taxi Rankto N3 into and alor	n Street, into McCabe Street into and a rismith into and along N3 to Durban, i ts Taxi Rank. ban (Drop passengers only): ng M13 to Pinetown into and along Old alley into and along N3 to Durban, into	oold Street into and along N3 ong R26 to Ficksburg, into along R26, into and along nto Old Dutch Road, Alice
12.19	return Forward T Route: From Crati into and a Road, Ano Johannesi Return Tri Route: From War into and a	roved Taxi Rank in Durban to Wander rip obe Street / Osborne Street Taxi Rank long N3 by passing Pietermartizburg, lerson Street, Troy Street, Plain Street ourg and return. p oderers Street Taxi Rank into Plain St long M2 East, into and along N3 pass	rers Street, Johannesburg to Park City k into First Avenue, Epsome Road, Un Harrismith to M2 West Johannesburg et, Wanderers Street, to Wanderers St reet, Troy Street, Anderson Street, inte ing Harrismith, and Pietermaritzburg t ni Road into Crabbe Street / Osborne	ngeni Road, Leopold Street, , into and along Harrow reet Taxi Rank o and along Harrow Road, o Durban, into Old Dutch
12.20	Forward T Route: From Cart Harrismith Qwaqwa T Alternative Phuthaditj Return Tri Route: From Qwa into and a Rank. Alternative From Qwa Crompton left into Al	roved Taxi Rank in Durban to approve rip wright Flats Taxi Rank into and along from Harrismith along R712, into and faxi Rank and return. elyinto and along N3 to R74, into al aba, Mampoi Street to Qwaqwa Taxi p ngwa Taxi Rank into and along Mamp long N3 to Durban, into Old Dutch Ro ely via Pinetown on return trips to Dur ngwa Taxi Rankto N3 into and along	oi Street, into and along R57, into and ad, Alice Street, left into Albert Street, ban (Drop passengers only): g M13 to Pinetown into and along Old alley into and along N3 to Durban into	d Street, into and along N3 to along Mampoi Street to R712, into and along R57 to along R712 to Harrismith, into Cartwright Flats Taxi Main Road right into

X	transport Department: Transport Province of KwaZulu-Natal	GAZETTE LGKZNG44-2016- OCT REGION: ALL
12.21	ROUTE 8 From approved Taxi Rank in Durban to approved Taxi Rank in Gingindlo Forward Trip Route: From Crabbe Street Taxi Rank, into Osborne Street, into First Avenue/S proceed to N2 at Ballito, proceed along the N2 to R258, into and along F Street, Gingindlovu, continue along Main Street to Gingindlovu Taxi Ran Return Trip Route: From Gingindlovu Taxi Rank into Main Street, into and along R258, into to Durban, right into Argyle Road, left into Umgeni Road, right into Leopor right into Alice Street, left into Albert Street, into Umgeni Road to Crabbe	tamfordhill Road into Argyle Road join M4 R258, into and along road R102 to Main k and return. N2, join M4 at Ballito; proceed along M4 old Street, right into Warwick Avenue,
12.22	ROUTE 17. From approved Taxi Rank in Durban to approved Taxi Rank in Stanger of Forward Trip Route: From Cartwright Flats Taxi Rank into Umgeni Road turn into Argyle Road R214 via Umhlali, join R102 via Shakaskraal turn into Chief Albert Luthu Dukuza/Stanger Taxi Rank and return. Return Trip Route: From KwaDukuza / Stanger Taxi Rank into Balcombe Road, into Chief A Shakaskraal, into R214 via Umhlali , into and along M4 to Durban, into A into Leopold Street, right into Warwick Avenue, right into Alice Street left Taxi Rank.	d and join M4, into and along M4, into li Street into Balcombe Road to Kwa Albert Luthuli Street, join the R102 via Argyle Road, left into Umgeni Road, right
12.23	ROUTE 8 ELANDSKOP INBOUND Route Description From (Origin) : Elandskop – Zondi Store Taxi Terminus MR7/ D1123 (KF To (Destination) : Berg Street Rank – below East (KPC0028) Route : D1122, MR7, Moses Mabhida (Edendale), Langalibalele (Long OUTBOUND From (Origin) : East Street Rank No.5 – below East (KPC0028) To (Destination) : Elandskop – Zondi Store Taxi Terminus MR &/D1122 ( Route : Hoosen Haffejee (Berg), Masukwana (East), Boom, Pietermari MR7, D1122 ALTERNATIVE ROUTINGS None RESTRICTION None SPECIAL CONDITIONS None DISPUTES AGAINST MAFUNZE, MPUMUZA, INADI, INCWADI TAXI A	gmarket), Retief, Hoosen Haffejee (Berg) (KPV0023) itz, Pine, Moses Mabhida (Edendale),
12.24	"ROUTE 19. From approved Taxi Rank in Durban to approved Taxi Rank in Nongoma Forward Trip Route: From Crabbe Street Taxi Rank left into Osborne Street, into First Avenue and join M4 proceed to N2 at Ballito, into and along N2 to R66, into and a long R34, turn to R66 to Nongoma by passing Ulundi to Nongoma Taxi Return Trip Route: From Nongoma Taxi Rank, turn into R66 by passing Ulundi, into and alon Eshowe, into and along N2, join M4 at Ballito, proceed along M4 to Durt Umgeni Road, right into Leopold Street, right into Warwick Avenue, right Umgeni Road, to Crabbe Street Taxi Rank.	a e / Stamfordhill Road into Argyle Road along R66 by passing Eshowe, into and Rank and return. ng R34, into and along R66 by passing ban, right into Argyle Road, left into



		transport Department: Transport Province of KwaZulu-Natal		GAZETTE LGKZNG44-2016- OCT REGION: ALL
1)	Application	Number: APP0082149	2)	Gazette Number: LGKZNG44-2016-OCT
3)	Applicant: S ID NO. 58072 Association:		4)	Applicant Address: 13 GRANITE GROVE AVOCA HILLS KWAZULU-NATAL 4000
5)		ence Holder: NOT APPLICABLE APPLICABLE	6)	Existing Licence Holder Address: NOT APPLICABLE
7)	Type of appl	ication: NEW OPERATING LICENCE	8)	Operating Licence Number: LKNKZN0123424
9)	Vehicle Type	e: MINIBUS	10)	1 X 11 (SEATED) + 0 (STANDING)
11)		EATER NORTH		
12.1	1.1EKUKHANYENI TO DURBAN FROM EMTSHEBHENI TAXI RANK(DESPATCHING POINT)ONM25/MR93, ALONG MR93, AROUND THA CIRCLE, PROCEED AND TURNING RIGHT INTO M27, ALONG M27 AND PROCEED INTO EKUKHANYENI, RETURN ALONG M27, TURNING LEFT INTO MR93, ALONG MR93, INTO KwaMASHU HIGHWAY(M25), ALONG M25, RIGHT INTO N2, ALONG THE N2, TURNING LEFT AT THE OFF-RAMP TO M21(INANDA ROAD) LEFT INTO INANDA ROAD, INTO SEA COW LAKE ROAD, RIGHT INTO NORTH COAST ROAD, INTO UMGENI ROAD AND CONTINUE AS PER(1.4)OR(1.5)BELOW, PICKING UP AND DROPPING OFF EN ROUTE.			
12.2	1.2AMATIWE(SS)INANDA TO DURBAN FROM EMTSHEBHENI TAXI RANK ON MR25/MR93, ALONG MR93, AROUND THE CIRCLE, PROCEED TURNING RIGHT INTO M27, AND PROCEED TO AMATIKWE(SS), AND RETURN ALONG M27, TURN LEFT INTO MR93, ALONG MR93, INTO KwaMASHU HIGHWAY(M25), ALONG M25, RIGHT INTO N2, ALONG N2, LEFT INTO INANDA ROAD(M21)OFF-RAMP, LEFT INT INTO INANDA ROAD, ALONG INANDA ROAD, INTO SEA COW LAKE ROAD, RIGHT INTO NORTH COAST ROAD, INTO UMGENI ROAD, AND CONTINUE AS PER (1.4)OR(1.5)BELOW.			
12.3	3 1.3 NYONI THWELENYE TO DURBAN FROM EMTSHEBHENI TAXI RANK ON MR25/MR93, AROUND THE CIRCLE, TURNING RIGHT INTO M27, ALONG M27, PASSING HLOLOHOLO AND PROCEED ALONG ALONG ROAD TO NYONI THWELENYE, AND RETURN TO M27, ALONG M27, LEFT INTO MR93, ALONG MR93, INTO MR936, INTO KwaMASHU HIGHWAY (M25),ALONG M25, RIGHT INTO THE N2,LEFT INTO INANDA ROAD(M21) OFF-RAMP, LEFT INTO INANDA ROAD, ALONG INANDA ROAD, INTO SEA COW LAKE ROAD, RIGHT INTO NORTH COAST ROAD, INTO UMGENI ROAD AND CONTINUE AS PER(1.4)OR (1.5) BELOW.			
12.4	NGOQOK FROM TH CIRCLE, HIGHWA RAMP, LE SOLDIER	TURNING RIGHT INTO M27, ALONG M27, LE Y(M25), TURN RIGHT INTO N2, ALONG THE EFT INTO M21, INTO SEA COW LAKE ROAD 'S WAY AND PROCEED TO SOLDIER'S WAY	eft in N2, Tu , Righ Y Taxi	NK ON MR25/MR93,ALONG MR93 AROUND THE ITO MR93/M25, ALONG M25, INTO KwaMASHU URN LEFT INTO THE M21 (INANDA ROAD)OFF- IT INTO NORTH COAST ROAD, -(INTO I RANK), OR (RIGHT INTO LEOPOLD STREET, D AND PROCEED TO CENTENARY ROAD TAXI

X		<b>transport</b> Department: Transport <b>Province of KwaZulu-Natal</b>		GAZETTE LGKZNG44-2016- OCT REGION: ALL
12.5	CONGO T FROM TH CIRCLE, 7 PROCEEL TURN LEI (R12), INT (RIGHT IN	URNING RIGHT INTO M27, ALOI O TO CONGO AND RETURN ALO FT INTO MR93, ALONG MR93, IN O UMGENI ROAD,-(INTO SOLDIE	BHENI TAXI RANK ON M25/MR93, AL NG M27, TURNING RIGHT INTO UN-N NG THE SAME ROUTE TURNING LEF TO KwaMASHU HIGHWAY (M25), INTO ER'S WAY AND PROCEED TO SOLDIE NTO WARWICK AVENUE, INTO CENT	IAMED ROAD AND FT INTO M27, ALONG M27, O NORTH COAST ROAD ER'S WAY TAXI RANK), OR
	INTO BAY	ROAD,-(LEFT INTO ARGYLE ROA TERRACE, RIGHT INTO STANG	.D, RIGHT INTO BRICKHILL ROAD, IN ER STREET, LEFT INTO ORDNANCE REET, RIGHT INTO FIELD STREET AN	ROAD, LEFT INTO
	RIGHT IN RANK. OR SOLDIER' INTO WAF OR RIGHT IN	TO WARWICK AVENUE, INTO CE S WAY, RIGHT INTO PINE STREI RWICK AVENUE, INTO CENTENA	EET, INTO RUSSEL STREET, LEFT II INTENARY ROAD AND PROCEED TO ET, INTO RUSSEL STREET, LEFT INT IRY ROAD AND PROCEED TO CENTE TO WARWICK AVENUE, RIGHT INTC SOLDIER'S WAY TAXI RANK.	O CENTENARY ROAD TAXI TO LEOPOLD SREET, RIGHT ENARY ROAD TAXI RANK.
12.6	FROM TH CIRCLE, F (D138), AI (ETHEMB NEWLANI RETURN (M25), AL ROAD), A NORTH C	E STARTING POINT AT EMSTHA PROCEED STRAIGHT PASSING I ONG NEWLANDS EXPRESS WA ENI)STORE TO EMEPHENI AND OS EXPRESS WAY, PROCEED AI ALONG NEWLANDS EXPRESS W ONG M25, RIGHT INTO N2, ALON LONG M21, INTO SEA COW LAKI OAST ROAD OR PROCEED ALO	CHOBENI(INANDA)/GWALA'S HOUSE BHENI TAXI RANK ON M25/MR93, AL NANDA POLICE STATION, ALONG NE Y, TURNING LEFT INTO DALMENY R RETURN ALONG DALMENNY ROAD, LONG NEWLANDS EXPRESS WAY T (AY, INTO MR93, ALONG MR93, INTO IG N2,LEFT INTO M25 OFF-RAMP,-(LI E ROAD, RIGHT INTO NORTH COAST NG THE OFF-RAMP, TURN LEFT INTO OAD, AND CONTINUE AS PER (1.4) (	ONG MR93,AROUND THE EWLANDS EXPRESS WAY OAD, CONTINUE PASSING TURNING LEFT INTO O GWALA'S HOUSE AND WAMASHU HIGHWAY EFT INTO M21 (INANDA ROAD, RIGHT INTO O M19(UMGENI ROAD)-INTO
12.7	1.7 NGON FROM TH INTO NEV CONTINU ALONG TI TURN LEF CONTINU	GCWENI E TAXI RANK AT EMSTHEBHENI VLANDA EXPRESS WAY (P138), E ALONG THE ROADP138, TURN HE ROAD TURNING RIGHT INTO T NEAR THE OLD POST OFFICE E PSAAING VUSUKUKHANYA PF D UNTIL THE T-JUNCTION WITH	ON M25/MR93, ALONG MR93 PASSI ALONG P138, TURING RIGHT AFTER IING RIGHT AFTER PASSING EMAST OLD MACHOBENI ROAD, ALONG OL E BUILDING AND CONTINUE PASSING RIMARY SCHOOL. AT THE T-JUNCTIC M27 AND PROCEED TO EMTSHEBHE	NG THE TRAFFIC CIRCLE PASSING EMASTEBHENI, EBHISINI, CONTINUE D MACHOBENI ROAD, G ZIMELENI STORE, DN WITH M27 AND
12.8	FROM TH CIRCLE, F TURNING NAMIBIA, NEWLANI KWAMAS CONTINU	E STARTING POINT AT EMTSHE PROCEED STRAIGHT PASSING I INTO F16 TREE ROAD, ALONG CONTINUE ALONG AN UN-NAMI DS EXPRESS WAY, ALONG NEW HU HIGHWAY (M25), ALONG M25 E ALONG THE OFF-RAMP TO TH	BIA (INANDA): NAMIBIA TO DURBAN BHENI TAXI RANK ON M25/MR93, AL NANDA POLICE STATION, ALONG NE F16 TREE ROAD, TURNING LEFT INT ED ROAD, TURN RIGHT INTO F16 TR LANDS EXPRESS WAY, INTO MR93, 5, TURN RIGHT INTO N2, ALONG N2, IE INTERSECTION WITH M19 (UMGE ENI ROAD AND CONTINUE AS PER (	EWLANDS EXPRESS WAY, O AN UN-NAMED ROAD TO EE ROAD, RIGHT INTO ALONG MR93, INTO LEFT INTO M21 OFF-RAMP, NI ROAD), LEFT INTO M19,

×	transport Department: Transport Province of KwaZulu-Natal	GAZETTE LGKZNG44-2016- OCT REGION: ALL
12.9	1.9 INANDA GLEBE/NAMIBIA/MASTEBHINI/NONHLANHLA'S PLA FROM EMTSHEBHENI TAXI RANK ON M25/MR93, ALONG THE M NEWLANDS EXPRESS WAY (P138), PASSING INANDA POLICE S LEFT INTO BHEKUZULU DRIVE, ALONG BHEKUZULU DRIVE, T NAMIBIA AND RETURN TURNING TO BHEKUZULU DRIVE OR TO PASSING THE FIRST LEFT, TURNING LEFT JUST BEFORE ETH UNTIL THE T-JUNCTION WITH BHEKUZULU DRIVE, TURN LEFT P138 AND PROCEED TO TAXI RANK IN EMTSHEBHENI ON M25	M25, PASSING THE TRAFFIC CIRCLE, INTO STATION-(INTO EMASTEBHISINI OR TURN URN LEFT INTO A ROAD LEADING TO URNING LEFT INTO ITHENDE DRIVE EMBENI BUTCHERY, ALONG THIS ROAD INTO BHEKUZULU DRIVE, RIGHT INTO
12.10	2. EMTSHEBHENI TO UMHLANGA ROCKS FROM EMTSHEBHENI TAXI RANK ON M25/MR93, ALONG MR93 ALONG THE M25, LEFT INTO THE N2, ALONG THE N2, LEFT INT INTO THE M41, ALONG THE M41, LEFT INTO AN OFF-RAMP TO UMHLANGA ROCKS DRIVE, INTO LIGHTHOUSE ROAD, LEFT IN TAXI RANK ON TANAGER WAY.	TO AN OFF-RAMP TO THE M41, RIGHT D UMHLANGA ROCKS DRIVE, LEFT INTO
12.11	ROUTE 4 FROM ANY OF THE ABOVE ROUTES IN 1 TO DURBAN : VIA SPI INTO MR93, ALONG MR93, INTO KWAMASHU HIGHWAY (M25), ALONG THE N2, LEFT INTO THE N3 ON RAMP, ALONG THE N3, CENTENARY ROAD AND PROCEED TO CENTENARY ROAD TAX INTO SOLDIERS WAY AND PROCEED TO SOLDIERS WAY TAXI RETURN ROUTES:	ALONG M25 TURN RIGHT INTO THE N2, INTO OLD DUTCH ROAD – (LEFT INTO XI RANK) OR (INTO ALICE STREET, RIGHT
	<ul> <li>4.1.FROM CENTENARY ROAD TAXI RANK RETURN TO WESTERN FREEWAY, M3 AND RETURN TO STARTING POINT ALONG THE SAME ROUTE IN REVERSE.</li> <li>4.2.FROM SOLDIERS WAY TAXI RANK INTO PINE STREET AND PROCEED TO THE WESTERN FREEWAY(N3)AND RETURN TO THE STARTING POINT AS IN 4.1.</li> </ul>	
	5.FROM ANY OF THE ABOVE STARTING POINTS TO DURBAN : VIA NORTH COAST ROAD: INTO MR93, ALONG THE MR93, INTO KWAMASHU HIGHWAY (M25), ALONG M25, INTO NORTH COAST ROAD, INTO UMGENI ROAD AND CONTINUE AS PER (1.4) OR (1.5) ABOVE.	

		transport	GAZETTE
2	N.N.	Transport	LGKZNG44-2016- OCT
- ATURE		Province of KwaZulu-Natal	REGION: ALL
12.12	ROUTE 2		
	2. EMTS	HEBHENI TO UMHLANGA ROCKS	
	Highway ( ramp to th Umhlanga	Emtshebheni Taxi Rank on M25/MR93, along MR9 (M25), along the M25, left into the N2, along the N2, ne M41, right into the M41, along the M41, left into a a Rocks Drive, left into Umhlanga Rocks Drive, into I into Tanager Way to the approved Taxi Rank in Tar	left into an off- n off-ramp to Lighthouse
	RETURN UMHLANG	ROUTE: GA ROCKS TO EMTSHEBHENI	
	2.2. From an approved Taxi Rank in Tanager Way, along Tanager Way, right into Lagoon Drive, right into Lighthouse Road, into Umhlanga Rocks Drive, ALTERNATE 1 : right into the on-ramp to the M41, along the M41 left into the N2, along the N2, left into the off-ramp to KwaMashu Highway (M25), right into KwaMashu Highway, along M25, into MR93, and proceed to Emtshebheni Taxi Rank on M25/MR93.		
	ALTERNATE 2 : Umhlanga Rocks Drive, right into Blackburn Road, right into North Coast Road, into KwaMashu Highway (M25), along the M25, into MR93 and proceed to Emtshebheni Taxi Rank on M25/MR93.		
	RESTRICTION No setting down of passengers on Umhlanga Rocks Drive and Blackburn Road on return leg, passengers to be dropped off only on forward leg.		
12.13	3 1.10 PUTCO DEPORT TO DURBAN VIA MSHAYAZAFE		
	FROM EMTSHEBHENI TAXI RANK ON M25/MR93, ALONG M25, TURN RIGHT INTO KWAMSHAYAZAFE (OLD CASSIM STORE), PROCEED ALONG THAT ROAD, TURNING RIGHT BEFORE DEPORT, PROCEED ALONG THE NARROW ROAD AND RETURN TURNING RIGHT INTO M25 AND PROCEED AS IN (1.4) OR (1.5) ABOVE.		
12.14	1.11 PUTCO DEPORT/SPORTS GROUND/SAWOTI		
	FROM EMTSHEBHENI TAXI RANK ON M25/MR93, ALONG M25, PASSING SHEMBE MEMEORIAL/KwaMAWULA, TURN LEFT INTO A ROAD OPPOSITE THE ROAD LEADING TO THE OLD PUTCO DEPORT, ALONG THIS ROAD TURNING LEFT JUST AFTER THE SPORTS GROUND, CONTINEU PASSING KwaSAWOTI, AT THE T-JUNCTION TURN RIGHT PROCEEDING UNTIL THE T-JUNCTION WHICH BECOMES WESTHAM DRIVE, TURN RIGHT PASSING THE SPORTS GROUND, TURN LEFT INTO M25.		
12.15	ROUTE 3		
	3. RETUR RANK	N ROUTES : DURBAN TO INANDA (EMTSHEBHE	ΝΙ ΤΑΧΙ
	3.1. FROM	I SOLDIERS WAY TAXI RANK :	
	RIGHT INTO FIELD STREET, INTO ALBERT STREET, INTO UMGENI ROAD (R102) INTO NORTH COAST ROAD, INTO KWAMASHU HIGHWAY (M25), INTO MR93 AND PROCEED TO EMTSHEBHENI TAXI RANK AND TO ANY OF THE STARTING POINTS MENTIONED IN THE FORWARD JOURNEY.		ID PROCEED TO EMTSHEBHENI TAXI RANK
	OR		
	ALONG TI		REET, INTO CANNONGATE ROAD INTO THE N3, HE N2, LEFT INTO KWAMASHU HIGHWAY (M25), EVERSE TO THE STARTING POINT.

×		transport Department: Transport Province of KwaZulu-Natal		GAZETTE LGKZNG44-2016- OCT REGION: ALL
12.16	3.3. FROM	I CENTENARY ROAD TAXI RANK:		
	ROAD, IN EMTSHEE	TO MARKET ROAD, LEFT INTO ALICE STF TO NORTH COAST ROAD, INTO KWAMAS BHENI TAXI RANK AND TO ANY OF THE S IN REVERSE.	HU HIGHWAY (M25) INTO M	93, PROCEED TO
	OR			
	LEOF THE KWA	T INTO MARKET ROAD, ALONG MARKET POLD STREET, INTO CANONGATE ROAD, N3 (WEST BOUND), INTO THE N2 ALONG MASHU HIGHWAY (M25), ALONG THE M29 ABOVE IN REVERSE TO THE STARTING	INTO THE N3 ALONG THE N2, LEFT INTO	
12.17				
	Into MR93	Y OF THE ABOVE STARTING POINTS TO ,along the MR93, into kwaMasuh Highway (Nue as per (1.4)or(1.5)		

	transport Department: Transport Province of KwaZulu-Natal		GAZETTE LGKZNG44-2016- OCT REGION: ALL	
1)	Application Number: APP0082150	2)	Gazette Number: LGKZNG44-2016-OCT	
3)	Applicant: SR THABEDE ID NO. 5807210809086 Association: INANDA TAXI OWNERS ASSOCI	<b>4)</b> IATION	Applicant Address: 13 GRANITE GROVE AVOCA HILLS KWAZULU-NATAL 4000	
5)	Existing Licence Holder: NOT APPLICABLE ID NO. NOT APPLICABLE	6)	Existing Licence Holder Address: NOT APPLICABLE	
7)	Type of application: NEW OPERATING LICEN	ICE 8)	Operating Licence Number: LKNKZN0123410	
9)	Vehicle Type: MINIBUS	10)	1 X 12 (SEATED) + 0 (STANDING)	
11) 12.1	Region: GREATER NORTH			
	1.1EKUKHANYENI TO DURBAN FROM EMTSHEBHENI TAXI RANK(DESPATCHING POINT)ONM25/MR93, ALONG MR93, AROUND THA CIRCLE, PROCEED AND TURNING RIGHT INTO M27, ALONG M27 AND PROCEED INTO EKUKHANYENI, RETURN ALONG M27, TURNING LEFT INTO MR93, ALONG MR93, INTO KwaMASHU HIGHWAY(M25), ALONG M25, RIGHT INTO N2, ALONG THE N2, TURNING LEFT AT THE OFF-RAMP TO M21(INANDA ROAD LEFT INTO INANDA ROAD, INTO SEA COW LAKE ROAD, RIGHT INTO NORTH COAST ROAD, INTO UMGENI ROAD AND CONTINUE AS PER(1.4)OR(1.5)BELOW, PICKING UP AND DROPPING OFF EN ROUTE.			
12.2	2 1.2AMATIWE(SS)INANDA TO DURBAN FROM EMTSHEBHENI TAXI RANK ON MR25/MR93, ALONG MR93, AROUND THE CIRCLE, PROCEED TURNING RIGHT INTO M27, AND PROCEED TO AMATIKWE(SS), AND RETURN ALONG M27, TURN LEFT INTO MR93, ALONG MR93, INTO KwaMASHU HIGHWAY(M25), ALONG M25, RIGHT INTO N2, ALONG N2, LEFT INTO INANDA ROAD(M21)OFF-RAMP, LEFT INT INTO INANDA ROAD, ALONG INANDA ROAD, INTO SEA COW LAKE ROAD, RIGHT INTO NORTH COAST ROAD, INTO UMGENI ROAD, AND CONTINUE AS PER (1.4)OR(1.5)BELOW.			
12.3	3 1.3 NYONI THWELENYE TO DURBAN FROM EMTSHEBHENI TAXI RANK ON MR25/MR93, AROUND THE CIRCLE, TURNING RIGHT INTO M27, ALONG M27, PASSING HLOLOHOLO AND PROCEED ALONG ALONG ROAD TO NYONI THWELENYE, AND RETURN TO M27, ALONG M27, LEFT INTO MR93, ALONG MR93, INTO MR936, INTO KwaMASHU HIGHWAY (M25),ALONG M25, RIGHT INTO THE N2,LEFT INTO INANDA ROAD(M21) OFF-RAMP, LEFT INTO INANDA ROAD, ALONG INANDA ROAD, INTO SEA COW LAKE ROAD, RIGHT INTO NORTH COAST ROAD, INTO UMGENI ROAD AND CONTINUE AS PER(1.4)OR (1.5) BELOW.			
12.4	NGOQOKAZI TO DURBAN FROM THE STARTING POINT AT EMTSHE CIRCLE, TURNING RIGHT INTO M27, ALOI HIGHWAY(M25), TURN RIGHT INTO N2, AI RAMP, LEFT INTO M21, INTO SEA COW L/ SOLDIER'S WAY AND PROCEED TO SOLD	BHENI TAXI RAN NG M27, LEFT IN LONG THE N2, TI AKE ROAD, RIGH DIER'S WAY TAXI	IK ON MR25/MR93,ALONG MR93 AROUND THE TO MR93/M25, ALONG M25, INTO KwaMASHU JRN LEFT INTO THE M21 (INANDA ROAD)OFF- IT INTO NORTH COAST ROAD, -(INTO RANK), OR (RIGHT INTO LEOPOLD STREET, O AND PROCEED TO CENTENARY ROAD TAXI	

2		transport		GAZETTE
		Transport		OCT
outre		Province of KwaZulu-Natal		REGION: ALL
12.5	CONGO T FROM TH CIRCLE, 7 PROCEEL TURN LEF (R12), INT (RIGHT IN	URNING RIGHT INTO M27, TO CONGO AND RETURN TINTO MR93, ALONG MR9 O UMGENI ROAD,-(INTO SC	THEBHENI TAXI RANK ON M25/MR93, J ALONG M27, TURNING RIGHT INTO UN ALONG THE SAME ROUTE TURNING L 3, INTO KwaMASHU HIGHWAY (M25), IN DLDIER'S WAY AND PROCEED TO SOLI HT INTO WARWICK AVENUE, INTO CEI	I-NAMED ROAD AND EFT INTO M27, ALONG M27, ITO NORTH COAST ROAD DIER'S WAY TAXI RANK), OR
	ALTERNA	TIVELY		
	INTO BAY SOLDIER	TERRÀCE, RIGHT INTO ST	ROAD, RIGHT INTO BRICKHILL ROAD, ANGER STREET, LEFT INTO ORDNANC I STREET, RIGHT INTO FIELD STREET	E ROAD, LEFT INTO
	SOLDIER		STREET, INTO RUSSEL STREET, LEFT O CENTENARY ROAD AND PROCEED 1	
	SOLDIER' INTO WAF OR	RWICK AVENUE, INTO CENT	TREET, INTO RUSSEL STREET, LEFT II TENARY ROAD AND PROCEED TO CEN	TENARY ROAD TAXI RANK.
			HT INTO WARWICK AVENUE, RIGHT IN D TO SOLDIER'S WAY TAXI RANK.	TO ALICE STREET, RIGHT
12.6	FROM TH CIRCLE, F (D138), AI (ETHEMB NEWLANI RETURN (M25), AL ROAD), A NORTH C	E STARTING POINT AT EMS PROCEED STRAIGHT PASSI ONG NEWLANDS EXPRESS ENI)STORE TO EMEPHENI A DS EXPRESS WAY, PROCEE ALONG NEWLANDS EXPRES DNG M25, RIGHT INTO N2, A LONG M21, INTO SEA COW OAST ROAD OR PROCEED	MACHOBENI (INANDA)/GWALA'S HOUS STHABHENI TAXI RANK ON M25/MR93, , NG INANDA POLICE STATION, ALONG S WAY, TURNING LEFT INTO DALMENY AND RETURN ALONG DALMENNY ROAI ED ALONG NEWLANDS EXPRESS WAY SS WAY, INTO MR93, ALONG MR93, INT ALONG N2,LEFT INTO M25 OFF-RAMP,- LAKE ROAD, RIGHT INTO NORTH COA ALONG THE OFF-RAMP, TURN LEFT IN ENI ROAD, AND CONTINUE AS PER (1.4	ALONG MR93,AROUND THE NEWLANDS EXPRESS WAY 'ROAD, CONTINUE PASSING D, TURNING LEFT INTO TO GWALA'S HOUSE AND TO KWAMASHU HIGHWAY (LEFT INTO M21 (INANDA ST ROAD, RIGHT INTO ITO M19(UMGENI ROAD)-INTO
12.7	1.7 NGON FROM TH INTO NEV CONTINU ALONG TI TURN LEF CONTINU	GCWENI E TAXI RANK AT EMSTHEBI VLANDA EXPRESS WAY (P1 E ALONG THE ROADP138, T HE ROAD TURNING RIGHT I T NEAR THE OLD POST OF E PSAAING VUSUKUKHANY O UNTIL THE T-JUNCTION W	HENI ON M25/MR93, ALONG MR93 PAS 38), ALONG P138, TURING RIGHT AFTE FURNING RIGHT AFTER PASSING EMA NTO OLD MACHOBENI ROAD, ALONG FICE BUILDING AND CONTINUE PASSI A PRIMARY SCHOOL. AT THE T-JUNCT /ITH M27 AND PROCEED TO EMTSHEB	SING THE TRAFFIC CIRCLE ER PASSING EMASTEBHENI, STEBHISINI, CONTINUE OLD MACHOBENI ROAD, ING ZIMELENI STORE, FION WITH M27 AND
12.8	FROM TH CIRCLE, F TURNING NAMIBIA, NEWLANI KWAMAS CONTINU	E STARTING POINT AT EMT PROCEED STRAIGHT PASSI INTO F16 TREE ROAD, ALC CONTINUE ALONG AN UN-1 DS EXPRESS WAY, ALONG HU HIGHWAY (M25), ALONG E ALONG THE OFF-RAMP T	IAMIBIA (INANDA): NAMIBIA TO DURBA SHEBHENI TAXI RANK ON M25/MR93, / NG INANDA POLICE STATION, ALONG DNG F16 TREE ROAD, TURNING LEFT IN VAMED ROAD, TURN RIGHT INTO F16 T NEWLANDS EXPRESS WAY, INTO MR9 B M25, TURN RIGHT INTO N2, ALONG N O THE INTERSECTION WITH M19 (UMG UMGENI ROAD AND CONTINUE AS PEF	ALONG MR93 AROUND THE NEWLANDS EXPRESS WAY, NTO AN UN-NAMED ROAD TO FREE ROAD, RIGHT INTO 3, ALONG MR93, INTO 2, LEFT INTO M21 OFF-RAMP, GENI ROAD), LEFT INTO M19,

	transport	GAZETTE	
4	Department:	LGKZNG44-2016-	
	Transport	OCT	
	Province of KwaZulu-Natal	REGION: ALL	
12.9	1.9 INANDA GLEBE/NAMIBIA/MASTEBHINI/NONHLANHLA'S PLACE FROM EMTSHEBHENI TAXI RANK ON M25/MR93, ALONG THE M25, PASS NEWLANDS EXPRESS WAY (P138), PASSING INANDA POLICE STATION LEFT INTO BHEKUZULU DRIVE, ALONG BHEKUZULU DRIVE, TURN LEF NAMIBIA AND RETURN TURNING TO BHEKUZULU DRIVE OR TURNING I PASSING THE FIRST LEFT, TURNING LEFT JUST BEFORE ETHEMBENI B UNTIL THE T-JUNCTION WITH BHEKUZULU DRIVE, TURN LEFT INTO BH P138 AND PROCEED TO TAXI RANK IN EMTSHEBHENI ON M25/MR93.	(INTO EMASTEBHISINI OR TURN T INTO A ROAD LEADING TO LEFT INTO ITHENDE DRIVE BUTCHERY, ALONG THIS ROAD	
12.10	2. EMTSHEBHENI TO UMHLANGA ROCKS		
	FROM EMTSHEBHENI TAXI RANK ON M25/MR93, ALONG MR93, INTO KwaMASHU HIGHWAY (M25), ALONG THE M25, LEFT INTO THE N2, ALONG THE N2, LEFT INTO AN OFF-RAMP TO THE M41, RIGHT INTO THE M41, ALONG THE M41, LEFT INTO AN OFF-RAMP TO UMHLANGA ROCKS DRIVE, LEFT INTO UMHLANGA ROCKS DRIVE, INTO LIGHTHOUSE ROAD, LEFT INTO TANAGER WAY TO AN APPROVED TAXI RANK ON TANAGER WAY.		
12.11	1 ROUTE 4		
	FROM ANY OF THE ABOVE ROUTES IN 1 TO DURBAN : VIA SPHAGHETT INTO MR93, ALONG MR93, INTO KWAMASHU HIGHWAY (M25), ALONG M ALONG THE N2, LEFT INTO THE N3 ON RAMP, ALONG THE N3, INTO OL CENTENARY ROAD AND PROCEED TO CENTENARY ROAD TAXI RANK) INTO SOLDIERS WAY AND PROCEED TO SOLDIERS WAY TAXI RANK AN	125 TURN RIGHT INTO THE N2, D DUTCH ROAD – (LEFT INTO OR (INTO ALICE STREET, RIGHT	
	RETURN ROUTES:		
	<ul> <li>4.1.FROM CENTENARY ROAD TAXI RANK RETURN TO WESTERN FREEWAY, M3 AND RETURN TO STARTING POINT ALONG THE SAME ROUTE IN REVERSE.</li> <li>4.2.FROM SOLDIERS WAY TAXI RANK INTO PINE STREET AND PROCEED TO THE WESTERN FREEWAY(N3)AND RETURN TO THE STARTING POINT AS IN 4.1.</li> </ul>		
	5.FROM ANY OF THE ABOVE STARTING POINTS TO DURBAN : VIA NORTH COAST ROAD: INTO MR93, ALONG THE MR93, INTO KWAMASHU HIGHWAY (M25), ALONG M25, INTO NORTH COAST ROAD, INTO UMGENI ROAD AND CONTINUE AS PER (1.4) OR (1.5) ABOVE.		

X	transport         Department:         Transport         Province of KwaZulu-Natal	GAZETTE LGKZNG44-2016- OCT REGION: ALL
12.12	ROUTE 2	
	2. EMTSHEBHENI TO UMHLANGA ROCKS	
	2.1. From Emtshebheni Taxi Rank on M25/MR93, along MR93, into KwaMashu Highway (M25), along the M25, left into the N2, along the N2, left into an off- ramp to the M41, right into the M41, along the M41, left into an off-ramp to Umhlanga Rocks Drive, left into Umhlanga Rocks Drive, into Lighthouse Road, left into Tanager Way to the approved Taxi Rank in Tanager Way.	
	RETURN ROUTE: UMHLANGA ROCKS TO EMTSHEBHENI	
	2.2. From an approved Taxi Rank in Tanager Way, along Tanager Way, right into Lag Lighthouse Road, into Umhlanga Rocks Drive, ALTERNATE 1 : right into the on-ramp left into the N2, along the N2, left into the off-ramp to KwaMashu Highway (M25), right along M25, into MR93, and proceed to Emtshebheni Taxi Rank on M25/MR93.	to the M41, along the M41,
	ALTERNATE 2 : Umhlanga Rocks Drive, right into Blackburn Road, right into North Coast Road, into K along the M25, into MR93 and proceed to Emtshebheni Taxi Rank on M25/MR93.	waMashu Highway (M25),
	RESTRICTION No setting down of passengers on Umhlanga Rocks Drive and Blackburn Road on ret dropped off only on forward leg.	urn leg, passengers to be
12.13	1.10 PUTCO DEPORT TO DURBAN VIA MSHAYAZAFE	
	FROM EMTSHEBHENI TAXI RANK ON M25/MR93, ALONG M25, TURN RIGHT IN (OLD CASSIM STORE), PROCEED ALONG THAT ROAD, TURNING RIGHT BEFOF ALONG THE NARROW ROAD AND RETURN TURNING RIGHT INTO M25 AND PR (1.5) ABOVE.	RE DEPORT, PROCEED
12.14	1.11 PUTCO DEPORT/SPORTS GROUND/SAWOTI	
	FROM EMTSHEBHENI TAXI RANK ON M25/MR93, ALONG M25, PASSING SHEME MEMEORIAL/KwaMAWULA, TURN LEFT INTO A ROAD OPPOSITE THE ROAD LE PUTCO DEPORT, ALONG THIS ROAD TURNING LEFT JUST AFTER THE SPORT PASSING KwaSAWOTI, AT THE T-JUNCTION TURN RIGHT PROCEEDING UNTIL BECOMES WESTHAM DRIVE, TURN RIGHT PASSING THE SPORTS GROUND, T	ADING TO THE OLD S GROUND, CONTINEU THE T-JUNCTION WHICH
12.15	ROUTE 3	
	3. RETURN ROUTES : DURBAN TO INANDA (EMTSHEBHENI TAXI RANK	
	3.1. FROM SOLDIERS WAY TAXI RANK :	
	RIGHT INTO FIELD STREET, INTO ALBERT STREET, INTO UMGENI ROAD (R102 ROAD, INTO KWAMASHU HIGHWAY (M25), INTO MR93 AND PROCEED TO EMTS AND TO ANY OF THE STARTING POINTS MENTIONED IN THE FORWARD JOUR	SHEBHENI TAXI RANK
	OR	
	3.2. RIGHT INTO FIELD STREET, LEFT INTO LEOPOLD STREET, INTO CANNONG ALONG THE N3 (WEST BOUND ), INTO THE N2, ALONG THE N2, LEFT INTO KW/ ALONG THE M25AND PROCEED AS IN (1.4.) ABOVE IN REVERSE TO THE STAR	AMASHU HIGHWAY (M25),

X	transport Department: Transport Province of KwaZulu-Natal	GAZETTE LGKZNG44-2016- OCT REGION: ALL
12.16	3.3. FROM CENTENARY ROAD TAXI RANK:	
	RIGHT INTO MARKET ROAD, LEFT INTO ALICE STREET , LEFT INTO ALBERT S ROAD, INTO NORTH COAST ROAD, INTO KWAMASHU HIGHWAY (M25) INTO N EMTSHEBHENI TAXI RANK AND TO ANY OF THE STARTING POINTS MENTION JOURNEY IN REVERSE.	193, PROCEED TO
	OR	
	3.4. RIGHT INTO MARKET ROAD, ALONG MARKET ROAD, RIGHT INTO LEOPOLD STREET, INTO CANONGATE ROAD, INTO THE N3 ALONG THE N3 (WEST BOUND), INTO THE N2 ALONG THE N2, LEFT INTO KWAMASHU HIGHWAY (M25), ALONG THE M25 AND PROCEED A IN (1.5) ABOVE IN REVERSE TO THE STARTING	
12.17	ROUTE 5 FROM ANY OF THE ABOVE STARTING POINTS TO DURBAN:VIA NORTH COAS Into MR93,along the MR93, into kwaMasuh Highway (M25)along M25,into North Coa and continue as per (1.4)or(1.5)	

		bepartment: Transport Province of KwaZulu-Natal		GAZETTE LGKZNG44-2016- OCT REGION: ALL
1)	Ар	plication Number: APP0082157	2)	Gazette Number: LGKZNG44-2016-OCT
3)	ID İ	pplicant: MP MAJOLA NO. 8504100719080 sociation: NOT AVAILABLE	4)	Applicant Address: P O BOX 3127 EMPANGENI 3880
5)		isting Licence Holder: NOT APPLICABLE NO. NOT APPLICABLE	6)	Existing Licence Holder Address: NOT APPLICABLE
7)	Тур	pe of application: NEW OPERATING LICENCE	8)	Operating Licence Number: NOTAVAILABLE
9)	Veł	hicle Type: METERED TAXI	10)	1 X 0-8 (SEATED) + 0 (STANDING)
11)	Reg	gion: ZULULAND		
12.1		FROM PORT OF RICHARDSBAY AT THE MAGISTER 50KM RADIUS DIRECT AND RETURN.	AL DIS	STRICT OF EMPANGENI TO POINTS WITHIN
		CHARTER SEVICE WITHIN THE PROVINCE OF KZN.		

		transport Department: Transport Province of KwaZulu-Natal			GAZETTE LGKZNG44-2016- OCT REGION: ALL
1)	Application	Number: APP0082160	2)	Gazette Number: LG	KZNG44-2016-OCT
3)	Applicant: K ID NO. 61057 Association: (PAULPIETE	155860084 2 ZAMOKUHLE TAXI ASSOCIATION	4)	Applicant Address: P.O BOX 944 PAULPIETERSBURG KWAZULU-NATAL 3180	
5)		ence Holder: NOT APPLICABLE APPLICABLE	6)	Existing Licence Hol NOT APPLICABLE	der Address:
7)	<b>Type of appl</b> CAPACITY A	ication: INCREASE IN CARRYING ND COV	8)	Operating Licence N LGKZN0303000591	umber:
9)	Vehicle Type	: MIDIBUS	10)	1 X 21 (SEATED) + 0	(STANDING)
11)	Region: UTH	IUKELA			
12.1	1. Passen Bus Stops 2. Entry o be supplie 3. Without 88 (2) (B) of such ag 4. At rank occupy th 5. Rank p major tow 6. The allo allocated has cause or as a re 7.The veh	r ranking on private property is not permitted w ed to the Board before issue operating license. I having entered into an agreement with other of of Act 22 of 2000, the picking up or setting dow greement must be supplied to the Board. s, whether on -street or off-street, only the taxis e rank, excess vehicles must hold elsewhere a ermits or letters of authority must be produced ns and cities. ocation of any route or portion of a route is subj in good faith and that such route will be invalid ed conflict due to it having been approved base sult of an error. In such instance the operating icle must be covered by motor vehicle insurance	ithout operate vn of p s that of t desig in resp ject to should d on in license ce as v	permission of the Landle ors on a common route, bassengers on such rout can be accommodated i gnated holding areas. beet of all ranks in munic the condition that it has d it transpire that the roun correct or false informate must be returned to the well as personal liability	ord, a copy of which must as contemplated by section te is not permitted. A copy n the demarcated area may cipal arrears, in particular been approved and te or portion thereof will, or tion supplied to the Board e Board for correction. insurance.
12.2	From Lun	APPROVED TAXI RANK AT LUNERBURG To erburg to join Mark Street, turn right to Middle S and pick passengers			
12.3	15.FROM	APPROVED TAXI RANK AT LUNTHILUNYE	TO AF	PROVED TAXI RANK I	N PAULPIETTERSBURG
		ilunye to join Mark Street, turn right to Middle s and pick passengers	Street,	turn left straight to Kruc	ger Street, straight into the
12.4	16.FROM	PAULPIETTERSBURG TO NEWCASTLE			
	From Pau	lpiettersburg Taxi Rank at Kruger Street, turn r	ight to	Joubert Street, turn righ	nt to Kerk Street, turn left to
	Madadeni	et, join R33, straight on with R33, turn right to F and drop passengers, straight with Voortrekke et, straight to Newcastle Taxi Rank, drop and p	er Stre	et, turn left with Kerk Str	
12.5	17.FROM	PAULPIETTERSBURG TO DURBAN			
	turn left to and drop	Ipiettersburg Taxi Rank at Kruger Street to Dur High Street to join R33, pass Stilwater, straigh bassengers, pass Tugela Ferry Taxi Rank and Cokey Street, straight into the rank and drop pa	nt into drop p	R33 to Dundee, turn rigi bassengers, pass Colen	ht into R33, pass Pomeroy so Road into R74, turn left

	transport         Department:         Transport         Province of KwaZulu-Natal	GAZETTE LGKZNG44-2016- OCT REGION: ALL
12.6	18.PAULPIETTERSBURG TO JOHANNESBURG	
	From Paulpiettersburg Taxi Rank turn right to Kruger Street, turn left to Joubert into R33, Piet Retief Taxi Rank and drop passengers, turn to N2 from R33, pass Ermelo and drop passengers, N2 from Ermelo, turn right to Border Street, turn right into Sluiten Street, turn left into Joubert Street, right into Ennis Street, pass passengers, left into Oosthuizen Street, right into Bethal at Road N17, from Be passengers, go straight into Scheepers Street, right into Danwal Street, turn rig from Trichard and drop passengers, go straight with Voortrekker Streetand usin Rank and drop passengers, from Kingross Taxi Rank use the main road and gu and drop passengers using the N17 from Leandra use Norda Street and go str drop passengers with the R29 and pass Devon, from Springs using the Ermelor right with R29, into Paul Kruger Street and then go straight to Benoni using the turn right to Main Reef Road, left into the R23 using the Heidelberg Road, right right to Dagerham Road, turn left to Bolton Road, turn to Liverpool Road, turn I Rank, drop and pick passengers, from Benoni Taxi Rank, turn right to Burming Road, left into Commission Street to Boksburg Taxi Rank and drop passengers M46 to Germiston turn right to Railway Street to Germiston Taxi Rank, drop an Germiston Taxi Rank, go straight, Rand Road, turn right to Jack Street, left into straight on the M2 to Johannesburg and turn left into Harron Road using the M Street, turn right into End Street, from End Street go straight to Noord and Cla passengers	ss Kerk Street, Piet Retief to left into Wedge Wood Lane, turn ss Ermelo Taxi Rank and drop ethal Taxi Rank and drop ght and take the N17 to Trichard, ng the N17 go to Kingross Taxi io straight to Leandra Taxi Rank raight to Springs Taxi Rank and o Road, go straight to the R29, turn e R29, turn left to Main Reef Road, t at the M56 Lancaster Road, turn left to Luton Road to Benoni Taxi ham Road, left to the M56, Lincoln s, turn right to Rondebult Road nd pick passengers, from o the M2 to Johannesburg, go I31 off ramp, turn left into Charles
12.7	1. BHADENI TO APPROVED TAXI RANK IN PAULPIETTERSBURG From Piensrand Road P271, turn left into High Street, turn left into Kruger Stree passengers. ALTERNATIVE ROUTE From Piensrand Road P271, turn left to join R33, straight to Mark Street, turn left Kerk Street, turn right into the Taxi Rank at Kruger Street, drop and pick passe	eft into Joubert Street, turn right into
12.8	5. From Mdwadlaza into Piensrand P271,turn left to join R33, straight into Mark	k Street turn into Joubert
12.9	2. FROM APPROVED TAXI RANK AT BILANYONI TO APPROVED TAXI RAN	NK IN PAULPIETTERSBURG
	From Piensrand Road P271, via Ngwanya, turn left to joinR33, straight into Ma turn left into Kruger Street right into Taxi Rank, pick and drop passengers	ark Street, turn left into High Street,
12.10	3. FROM APPROVED TAXI RANK AT DUMBE LOCATION TO APPROVED T PAULPIETTERSBURG	AXI RANK IN
	From Dumbe Location turn right to join R33, straight into Mark Street, turn left i Street, right into the Taxi Rank, pick and drop passengers	into High Street, turn left into Kruger
12.11	4.FROM APPROVED TAXI RANK AT NKEMBENI TO APPROVED TAXI RAN From Piensrand Road P271 turn left to join Paulpietersburg from Tholakele joir join R33, straight into Mark Street, turn into High Street, turn left into Kruger Str and pick passengers Alternative Route From Piensrand Road P271, turn left to join R33, straight to Mark Street, turn in Kerk Street, turn right into the Taxi Rank, pick and drop passengers	n Piensrand Road P271, turn left to reet, right into the Taxi Rank, drop
12.12	7. FROM APPROVED TAXI RANK AT LONGRIDGE TO APPROVED TAXI RANI	K IN PAULPIETTERSBURG
	From Longridge turn left to join R33, straight to Paulpiettersburg, turn left to Hig Street, straight into the rank, drop and pick passengers	gh Street, turn right into Kruger

	transport         Department:         Transport         Province of KwaZulu-Natal	GAZETTE LGKZNG44-2016- OCT REGION: ALL
12.13	8. FROM APPROVED TAXI RANK AT LUJOJWANA TO APPROVED TAXI RA	ANK IN PAULPIETTERSBURG
	From Lujojwana, Piensrand Road P271, turn left to join R33, straight into Mark turn right into the Taxi Rank, drop and pick passengers	Street, turn left into Joubert Street,
12.14	9. FROM APPROVED TAXI RANK AT MANGOSUTHU TO APPROVED TAXI	RANK IN PAULPIETTERSBURG
	From Mangosuthu into Piensrans Road P271, turn left to R33, straight INTO M turn right into Taxi Rank, drop and pick passengers	lark Street, turn into Joubert Street,
12.15	10. FROM APPROVED TAXI RANK AT OPHUZANE TO APPROVE DTAXI RA	ANK IN PAULPIETTERSBURG
	From Ophuzane, join Piensrand Road P271, turn left to join R33, straight into I Street, turn right into Kerk Street, turn right into the Taxi Rank, drop and pick p	
12.16	11. FROM APPROVED TAXI RANK IN THOLAKELE TO PAULPIETERSBUR	G
	Join Piensrand Road P271, turn left to join R33 straight into Mark Street, turn I Kruger Street, into the Rank, pick and drop passengers	eft into High Street, turn left into
12.17	12. FROM APPROVED TAXI RANK AT UBIVANYANA T APPROVED TAXI R	ANK IN PAULPIETTERSBURG
	From Uubivanyana turn left to join R33, straight to Paulpiettersburg, turn left to Street, straight into the rank, pick and drop passengers	High Street, turn right into Kruger
12.18	13. FROM APPROVED TAXI RANK AT KLEMPSLUST TO APPROVED TAXI	RANK IN PAULPIETTERSBURG
	From Klempslust turn left to join R33, straight to PaUlpiettersburg, turn left to F Street, straight into the rank, drop and pick passengers	ligh Street, turn right into Kruger
12.19	<ol> <li>VRYHEID</li> <li>From Taxi Rank Paulpietersburg to Vryheid straight to Natal Spar turn right into Vryheid.</li> </ol>	o R33 right into Taxi rank in

			transport Department: Transport Province of KwaZulu-Natal			GAZETTE LGKZNG44-2016- OCT REGION: ALL
1)	Ар	plication N	lumber: APP0082168	2)	Gazette Number: LG	KZNG44-2016-OCT
3)	ю	NO. 72122	ATRICK MOFO FAKUDE 55935086 NONGOMA TAXI ASSOCIATION	4)	Applicant Address: PO BOX 1857 NONGOMA 3950	
5)		isting Lice NO. 53091	nce Holder: EM MGABHI 55429087	6)	Existing Licence Hol P.O. BOX 1851 NONGOMA KWAZULU-NATAL KWA-ZULU NATAL 3950	der Address:
7)	Ту	pe of appli	cation: NORMAL TRANSFER	8)	Operating Licence N	umber: LKNKZN017814
9)	Ve	hicle Type	: NOT AVAILABLE	10)	1 X 15 (SEATED) + 0	(STANDING)
11)	Re	gion: ZUL	JLAND			
12.1		FROM NO From an a Ulundi and R66 and p up will be i Dokodwen into right ir left into So right and (i Umngeni F forward row 1.1 ALTEF From appr through Ur Station, pr 1.2 ALTEF From appr M13. Drop	A TAXI ASSOCIATION INGOMA TO DURBAN pproved Nongoma Taxi Rank, turn right to No I Melmoth (No drop or pick up will be made). F ass Eshowe. From Eshowe town turn left to To made). Proceed along R66 and pass Gingindle i N2 on-ramp turn right and join N2 Toll Road to M4 (drop may be made, no pick ups), and ldiers Way (drop off at the Kings Gate), turn ri drop can de made at Market, no pick-ups, no Road, and exit left to Osborne Street at the app ute in reverse. RANTIVE ROUTE NO.1 oved Taxi Rank in Nongoma follow route as p mvoti Plaza and exit to R102 at the Gateway N oceed to Leopold Road and drop off at King's RNATIVEROUTENO.2 oved Taxi Rank in Nongoma, proceed to N2 T -off at Engen Garage, cross over to Warwick / poceed to an approved rank at Osborne Street	Proceed otal Ga ovu (N- , pass proceed ght into proved er no.1 <i>I</i> all to Gate a Foll Roa Avenue	d into R34 and pass Nd arage (which is refreshn o drop or pick up will be through Umvoti Plaza a ed along M4 to Durban i o Leopold Road reachir ps. Proceed to Albert R Taxi Rank. Off load, lo above up to Ballito, pr Umngeni Road, turn lef and proceed along as do ad, exiting left into N3. F e, into Alice Road (drop	undulu and turn right into nent area. No drop or picks e made), and proceed to and pass Ballito and turn nto Ordinance Road, turn og Warwick Avenue, turn oad and turn right to ad and return along the occeed along N2 Toll Road t and drop off at the Durban etailed above.
12.2		N /A				

		transport			GAZETTE
2		Department: Transport			LGKZNG44-2016- OCT
-		Province of KwaZulu-Natal			REGION: ALL
1)	Application I	Number: APP0082175	2)	Gazette Number: LG	KZNG44-2016-OCT
·	ID NO. 55092	W. NTOMBELA 245301085 SIZWE TAXI ASSOCIATION	4)	Applicant Address: PO BOX 15571 ARBOR PARK NEWCASTLE 2940	
	Existing Lice ID NO. NOT /	ence Holder: NOT APPLICABLE APPLICABLE	6)	Existing Licence Hole NOT APPLICABLE	der Address:
7)	Type of appl	ication: NEW OPERATING LICENCE	8)	Operating Licence N	umber: NOTAVAILABLE
		: MINIBUS TAXI	10)	1 X 9-16 (SEATED) +	0 (STANDING)
11)	Region: AMA	JUBA			
12.1	Danhause	E TO DUNDEEFrom Newcastle Taxi Rank into to Dundee Taxi Rank and return.NO PICKIN UP OR DROPPING OFF EN ROUTE ON RET	G UP	EN ROUTE ON FORWA	
12.2		CASTLE - DURBANFrom Newcastle Taxi Rank to N11,bypass ladysmith,Estcourt,Mooiriver,F			
12.3	5. NEWCASTLE - EMPANGENIFrom Newcastle Taxi Rank,into Voortrekker Street,turn left to Kirkland Street,turn right to allen Street via Arbor park surburbs,turn left into N11 Road,turn right to P486 via Blauchbosch to Utrecht,turnright to Utrecht Road,intersection enter P41(R34),turn left at Blood river on P41(R33) and R34 via Stilwater BP Garage to Vryheid,turn right at cross Roads to PP523(R34) vai-Vryheid,pass Melmoth,turn left to Enkwalini Ndundulu area,into P47(R34) into Empangeni Main Road,turn right at Boxer Shopping Centre 'A' Taxi Rank Empangeni.				ia Blauchbosch to P41(R33) and R34 via ass Melmoth,turn left to
12.4	Rank and	ADYSMITHFrom Newcastle Taxi Rank into Vo return with passenger via same route.NO PIC UP OR DROPING OFF EN ROUTE ON RETU	KING	UP EN ROUTE ON FOF	
12.5	Marchison	ASTLE TO PAULPIETERSBURGFrom Newca Street right into Allen Street,turn left into N11 34 towards Still Water,from Still Water turn left	turn ri	ght to join P483 turn righ	nt R34 turn left at Blood
12.6	Street take passenge	E TO PIETERMARITZBURGFrom Newcastle e N11 bypass ladysmith,Estcourt to N3 bypass rs via same route.NO PICKING UP EN ROUTE IG OFF EN ROUTE ON RETURN JOURNEY.	Mooir	viver, Howick to Pitermari	tzburg and return with
12.7					
12.8	Street,righ to R34 Ro	8. NEWCASTLE TO VRYHEIDSizwe Taxi Rank in Newcastle to join Voortrkker Street turn left into Marrchison Street, right into Allen Street Continue with N11,turn right P483 Road,turn right to R34 road,turn left at Bllod River to R34 Road into Vryheid join Kerk Street up to Vryheid Station Taxi Rank and return over the same route.RESTRICTION: PASSENGER TO BE PICKED AND DROPPED OF AT BLOOD RIVER ONLY.			oad,turn left at Bllod River over the same
12.9		FROM OSIZWENI TO MADADENIFrom Osizvo join P483 at Empompini Teku, Khuzani then			ng authorised public road
12.10	Empompir	OSIZWENI TO MADADENIAII section at Osize ni Teku,Khuzani then turn right to join BR2 into d public transport route via Madadeni Shopping facilities.	Mada	deni passing Breuery th	en use any other



## transport

Department: Transport **Province of KwaZulu-Natal** 



OCT REGION: ALL

12.11 ROUTE 110SIZWENI TO UTRECHT & RETURN(a) From Osizweni Section C,D&E via Top Rank towards Empompini join P483 Road via Kubeka stand Eshlahleni Jackalaspan Dicks turn off Mndozo School H\Khumalo Stand, Esiteshini, Rautmans Dairy Stop, Zimbuthu Area Stop, KwaCele Stop via either White City Emadaleni to Utrecht taxi Rank.Return as same as forward routeRestriction.No restriction to and from(b) From Osizweni Section via Makhanya, Ema Four P483 Road via Enyonini Stop, Emasangweni stop Dicks bus stop, Zimbutb Area via either White City or Emadeleni until Utrecht Taxi Rank.RETURN: SAME AS FORWARD ROUTE.RESTRICTION: NO RESTRICTION TO AND FROM.(c) From Osizweni C,D &E via Top Rank,Emathangini,Emaromeni Esitolo Esibomvu Xolani towards Empompini via P483 Road to Dick turn off Mndozo bus Stop to Madeleni until Utrecht Taxi Rank.RETURN: SAME AS FORWARD ROUTE.RESTRICTION:NO RESTRICTION TO AND FROM.(d)From Osizweni Section C,D &E via khuzani,Manzana & join main road to P483 dicks turn off Mndozo bus Stop Zimbuthu Area, Kwacele Stop via White City or Emadeleni until Utrecht Taxi Rank.RETURN:SAME AS ORWARD ROUTE RESTRICTION:NORESTRICTION TO AND FROM. 12.12 ROUTE 3 OSIZWENI TO NEWCASTLE AND RETURNA. From Osizweni Section A,D&F via Top Rank,Ward Five towards Empompini and join Main Road P483 join N11 turn right into Allen Street turn left into Kirklands Street.turn into Voortrekker Street into Newcastle Taxi Rank RETURN: SAME AS FORWARD ROUTERESTRICTION: NO RESTRICTION TO AND FROM.B. Freom Osizweni Section C,D & F Pass Makhanya Emafour, Jakkalspan and join P483 turn N11, turn right into Allen Street left into Kirkland Street, turn right into Voortrekker Street into Newcastle Taxi Rank.RETURN: SAME AS FORWARD ROUTE.RESTRICTION: NO RESTRICTION TO AND FROM.C. From Osizweni Section C,D & F Emathangini, Emaromeni, Esitolo Esitolo, Esimbomvini, Xolani towards Empompini and join P483, turn right into Hardwick Street, left into Harding Street, right into Allen Street, left into Sutherland, turnright into Voortrekker Street into Newcastle taxi rank.RETURN:SAME AS FORWARD ROUTERESTRICTION TO AND FROM.D.From Osizweni Section C,D &F pass Khuzani, Manzana, and join P483, turn right into Asiphepe Road, Albert Wessels Road, turn right into Hardwick Street left into Murchison Street turn right into Voortrekker Street int Newcastle taxi rank.RETURN:SAME AS FORWARD ROUTE, RESTRICTION:NO RESTRICTION TO AND FROM.E. From Mndozo via Dicks, join P483, turn right into Asiphephe Road, into Albert Wessels Street, turn right into Farraday Street, right into Hardwick Street, left into Murchison Street, turn right into Voortrekker Street into Newcastle taxi rank.RETURN:SAME AS FORWARD ROUTE.RESTRICTION:NO RESTRICTION TO AND FROM. 12.13 17. Newcastle to SpringFrom Sizwe Taxi Rank Newcastle into Voortrekker street, turn left into Kirkland street left into Allen street into N11 R23 Volkrus until Pienaar street, then left into R23 again passing Greylingstad, turn right into R51 passing Balfour Nigel up to Spring into second street then to long distance taxi at model transfer centre and return on the same route NO PICKING UP EN ROUTE ON FORWARD JOURNEY, NO PICKING UP OR DROPPING OFF EN ROUTE ON RETURN JOURNEY. 1. NEWCASTLE TO JOHANNESBURG From Newcastle Taxi rank, join Voortrekker Street, left to Kirkland 12.14 Street, turn left to allen Street, turn left to N11 to R23 until Pienaar Street, turn left to Allen Street, turn leftto N11 to R23 until Pienaar Street in Volkrust turn left into R23, pass Greylingstrad, Balfour, turn right into N3, turn into M2, off to Harrow, into Anderson, turn right to RissikStreet, turn right to Devilliers, turn left into Wanderers, into park City Rank.Return jouney,depart from ark City Rank, Devilliers Street,turn left Harrison Street,turn right into CommissionerStreet.turn left into Simmond Street.into M2 East into N3 and then continue with same route.Newcastle 12.15 4. NEWCASTLE - ERMELOFrom Newcastle Terminus Taxi Rank, into Voortrekaar, turn left into Kirkland Street, turn left into Allen Street, into P354T, into N11-4, pass Charlestown, pass Volkrust, pass Amersfort entr with N11 Road to Ermelo with Kerk Street and turn right into Ermelo Taxi Rank 12.16 7. NEWCASTLE TO JOHANNESBURGFrom Newcastle Taxi rank.join Voortrekker Street,left to Kirkland Street turn left to allen Street turn left to N11 to R23 until Pienaar Street turn left to Allen Street turn leftto N11 to R23 until Pienaar Street in Volkrust turn left into R23, pass Greylingstrad, Balfour, turn right into N3, turn into M2, off to Harrow,into Anderson,turn right to Rissik Street,turn right to Devilliers,turn left into Wanderers,into park City Rank Return jouney, depart from ark City Rank, Devilliers Street, turn left Harrison Street, turn right into Commissioner Street, turn left into Simmond Street, into M2 East into N3 and then continue with same route. 12.17 12. NEWCASTLE - PIET RETIEFFrom Newcastle Taxi Rank, into Terminus Street, turn right to Voortrkker Street,turn left to Kirkland Street,turn left to Allen Street,turn left to N11, pass Charlestorm,into Langsnek Street at Volkrust, turn right at De Kock Street into R543, pass Vukuzakhe Township into Van Rebeck Street at

Wakkerstroom,turn left to Kruger Street into R543,pass Vukuzakie Township into Van Rebeck Street at Piet Retief,turn right to Zuidend street,turn left into Westend Street,into Piet Retief Taxi Rank.

	bepartmen Transport Province of				GAZETTE LGKZNG44-2016- OCT REGION: ALL
1)	Application Number: AP	P0082176	2)	Gazette Number: LG	KZNG44-2016-OCT
3)	Applicant: NS SHANGAS ID NO. 6810275342083 Association: NQETHO T	SE AXI OWNERS ASSOCIATION	4)	Applicant Address: 50 BERENDENE 6 UNION LANE PINETOWN KWA-ZULU NATAL 3610	
5)	Existing Licence Holder ID NO. 6811275364085	CM NGWANE	6)	Existing Licence Ho PO BOX 12944 HILLCREST 3650	lder Address:
7)	Type of application: NO	RMAL TRANSFER	8)	Operating Licence N LGKZN1503000989	
9)	Vehicle Type: MINIBUS		10)	1 X 15 (SEATED) + 0	(STANDING)
· ·	Region: DURBAN WEST				
12.1	NQETHO TAXI OWNE ROUTE 1: 1. NQETHO/ KWANG FROM NGWELE ROA HILLCREST TAXI RAI EMBERTON, GILLITT		D, THEN D R103 C NTO OLE	LD MAIN ROAD, LEFT MAIN ROAD, TURN F	INTO M13 PASS RIGHT TO ANDERSON
12.2	TWIN TO PINETOWN fROM TWIN ROAD BE HILLCREST TAXI RAI EMBERTON,GILLITS,	ECOMING FISCHER ROAD,TH NK AND DROP,TURN LEFT TO MAYTIME,KLOOF,LEFT INTO /N AND RETURN ALONG THE	O R103 C OLD MA	LD MAIN ROAD,LEFT IN ROAD,TURN RIGH	INTO M13 PASS
12.3	KWANGCOLOSI TO E FROM NGWELE ROA TOWARDS HILLCRES M13,LEFT INTO N3,LI SHOPPING CENTRE, PICK UP,AND RETUR	DURBAN D TAXI RANK BECOMING FIS ST TAXI RANK AND DROP,TU EFT INTO SPINE ROAD,DROF BACK INTO N3,LEFT INTO BE IN ALONG THE SAME ROUTE CTION:-RANK PERMITS FOR T	RN LEFT OFF ON REA RO	TO R103 OLD MAIN F ILY AT CALTEX GARA AD NORTH,INTO OLD ERVE.	ROAD,LEFT INTO GE OPPOSITE PAVILLION DUTCH ROAD DROP AND
12.4	KWANGCOLOSI/NQE FROM NGWELE ROA TOWARDS HILLCRES N3,LEFTINTO SPINE CENTRE,BACK INTO UP,AND RETURN ALC	THO TO DURBAN D TAXI RANK BECOMING FIS ST TAXI RANK AND DROP,TU ROAD,DROP OFF ONLY AT C N3,LEFT INTO BEREA ROAD DNG THE SAME ROUTE IN RE CTION:-RANK PERMITS FOR T	RN LEFT ALTEX ( NORTH, ESERVE	TO R103 OLD MAIN L GARAGE OPPOSITE P INTO OLD DUTCH RO	EFT INTO M13,LEFT INTO AVILLION SHOPPING AD,DROP AND PICK
12.5	HILLCREST TO PIETE FROM HILLCREST TA INCHANGA ROAD TO RETURN	ERMARITZBURG AXI RANK TURN TO N3 R103 <sup>-</sup> DOIN OLD MAIN REDMOR C/ ICTION: RANK PERMITS FOR	ATORIDO	GE TURN TO N3 TO PI	ETERMARITZBURG AND

X	transport         Department:         Transport         Province of KwaZulu-Natal	GAZETTE LGKZNG44-2016- OCT REGION: ALL
12.6	ROUTE 2: 2. NQETHO / KWANGCOLOSI TAXI RANK TO WATERFALL FROM NGWELE ROAD BECOMING FISHER ROAD, TURN RIGHT INTO BRAKEN DROP, TURN RIGHT AGAIN INTO INANDA ROAD TO WATERFALL TAXI RANK O AND PICK UP, AND RETURN ALONG THE SAME ROUTE IN REVERSE.	
12.7	ROUTE 6 KWANGCOLOSI TO DURBAN VIA INANDA FROM NGWELE ROAD TAXI RANK,INTO P259,RIGHT INTO P100,RIGHT INTO P P93/M25,INTO NORTH COAST,JOINING UMGENI ROAD,INTO OLD DUTCH ROA RETURN ALONG THE SAME ROUTE IN RESERVE. CONDITION/RESTRICTION:- ABOVE ROUTE TO BE SUBMITTED BY EACH MEMBER.	D,DROP AND PICK UP,AND

		transport Department: Transport Province of KwaZulu-Natal			GAZETTE GKZNG44-2016- CT EGION: ALL
1)	Application N	Number: APP0082186	2)	Gazette Number: LGKZ	NG44-2016-OCT
3)	Applicant: SI ID NO. 54101 Association:		4)	Applicant Address: PO BOX40420 REDHILL 4071	
5)	Existing Licence Holder: RT DLAMINI ID NO. 5207155581081		6)	Existing Licence Holder 34 KARATEEN GARDEN NEWLANDS EAST KWAZULU NATAL KWA-ZULU NATAL 4039	
7)	Type of appli	cation: DECEASED TRANSFER	8)	Operating Licence Num	ber: LKNKZN0154634
9)	Vehicle Type	: NOT AVAILABLE	10)	1 X 18 (SEATED) + 0 (ST	FANDING)
11)	Region: GRE	ATER NORTH			
	FROM EN CIRCLE, F RETURN ALONG M LEFT INT	ANYENI TO DURBAN ITSHEBHENI TAXI RANK(DESPATCHING PC PROCEED AND TURNING RIGHT INTO M27, ALONG M27, TURNING LEFT INTO MR93, A 25, RIGHT INTO N2, ALONG THE N2, TURN D INANDA ROAD, INTO SEA COW LAKE RO ROAD AND CONTINUE AS PER(1.4)OR(1.5)E	, alón Long Ing Le Ad, Ri	IG M27 AND PROCEED II MR93, INTO KwaMASHU EFT AT THE OFF-RAMP T IGHT INTO NORTH COAS	NTO EKUKHANYENI, HIGHWAY(M25), O M21(INANDA ROAD), T ROAD, INTO
12.2	FROM EM TURNING INTO MRS LEFT INTO SEA COW	WE(SS)INANDA TO DURBAN ITSHEBHENI TAXI RANK ON MR25/MR93, A RIGHT INTO M27, AND PROCEED TO AMA 93, ALONG MR93, INTO KwaMASHU HIGHW O INANDA ROAD(M21)OFF-RAMP, LEFT INT / LAKE ROAD, RIGHT INTO NORTH COAST .5)BELOW.	TIKWE AY(M2 TINTO	E(SS), AND RETURN ALO 25), ALONG M25, RIGHT II INANDA ROAD, ALONG I	NG M27, TURN LEFT NTO N2, ALONG N2, INANDA ROAD, INTO
12.3	FROM EN ALONG M RETURN (M25),ALC ROAD, AL	I THWELENYE TO DURBAN ITSHEBHENI TAXI RANK ON MR25/MR93, A 27, PASSING HLOLOHOLO AND PROCEED TO M27, ALONG M27, LEFT INTO MR93, AL DNG M25, RIGHT INTO THE N2,LEFT INTO II ONG INANDA ROAD, INTO SEA COW LAKE ROAD AND CONTINUE AS PER(1.4)OR (1.5)	ALON ONG N NAND ROAL	G ALONG ROAD TO NYC /IR93, INTO MR936, INTO A ROAD(M21) OFF-RAMP D, RIGHT INTO NORTH C	DNI THWELENYE, AND KwaMASHU HIGHWAY 2, LEFT INTO INANDA
12.4	NGOQOK FROM TH CIRCLE, 1 HIGHWAY RAMP, LE SOLDIER'	EBHENI TO DURBAN VIA NGOQOKAZI: AZI TO DURBAN E STARTING POINT AT EMTSHEBHENI TAX TURNING RIGHT INTO M27, ALONG M27, LE ((M25), TURN RIGHT INTO N2, ALONG THE IFT INTO M21, INTO SEA COW LAKE ROAD S WAY AND PROCEED TO SOLDIER'S WAY TO WARWICK AVENUE, INTO CENTENARY	eft in N2, tu , righ / taxi	TO MR93/M25, ALÓNG M JRN LEFT INTO THE M21 T INTO NORTH COAST R RANK), OR (RIGHT INTO	25, INTO KwaMASHU (INANDA ROAD)OFF- ROAD, -(INTO LEOPOLD STREET,

		transport Department: Transport		GAZETTE LGKZNG44-2016- OCT
Statutes.		Province of KwaZulu-Nata		REGION: ALL
12.5	CONGO T FROM TH CIRCLE, 7 PROCEEL TURN LEF (R12), INT (RIGHT IN	URNING RIGHT INTO M27, TO CONGO AND RETURN TINTO MR93, ALONG MR9 O UMGENI ROAD,-(INTO SC	STHEBHENI TAXI RANK ON M25/MR93, ALONG M27, TURNING RIGHT INTO U ALONG THE SAME ROUTE TURNING I 3, INTO KwaMASHU HIGHWAY (M25), II DLDIER'S WAY AND PROCEED TO SOL HT INTO WARWICK AVENUE, INTO CE	N-NAMED ROAD AND LEFT INTO M27, ALONG M27, NTO NORTH COAST ROAD DIER'S WAY TAXI RANK), OR
	ALTERNA	TIVELY		
	INTO BAY SOLDIER	TERRÀCE, RIGHT INTO ST	ROAD, RIGHT INTO BRICKHILL ROAD, ANGER STREET, LEFT INTO ORDNAN STREET, RIGHT INTO FIELD STREET	CE ROAD, LEFT INTO
	SOLDIER		STREET, INTO RUSSEL STREET, LEF O CENTENARY ROAD AND PROCEED	
	SOLDIER' INTO WAF OR	RWICK AVENUE, INTO CENT	TREET, INTO RUSSEL STREET, LEFT TENARY ROAD AND PROCEED TO CEN IT INTO WARWICK AVENUE, RIGHT IN	NTENARY ROAD TAXI RANK.
			TO SOLDIER'S WAY TAXI RANK.	ITO ALICE STREET, RIGHT
12.6	FROM TH CIRCLE, F (D138), AI (ETHEMB NEWLANI RETURN (M25), AL ROAD), A NORTH C	E STARTING POINT AT EMS PROCEED STRAIGHT PASSI ONG NEWLANDS EXPRESS ENI)STORE TO EMEPHENI / DS EXPRESS WAY, PROCES ALONG NEWLANDS EXPRE DNG M25, RIGHT INTO N2, / LONG M21, INTO SEA COW OAST ROAD OR PROCEED	EMACHOBENI (INANDA)/GWALA'S HOUS STHABHENI TAXI RANK ON M25/MR93, NG INANDA POLICE STATION, ALONG S WAY, TURNING LEFT INTO DALMEN' AND RETURN ALONG DALMENNY ROA ED ALONG NEWLANDS EXPRESS WAY SS WAY, INTO MR93, ALONG MR93, IN ALONG N2, LEFT INTO M25 OFF-RAMP, LAKE ROAD, RIGHT INTO NORTH COA ALONG THE OFF-RAMP, TURN LEFT II ENI ROAD, AND CONTINUE AS PER (1.4	ALONG MR93,AROUND THE S NEWLANDS EXPRESS WAY Y ROAD, CONTINUE PASSING AD, TURNING LEFT INTO Y TO GWALA'S HOUSE AND ITO KWAMASHU HIGHWAY -(LEFT INTO M21 (INANDA AST ROAD, RIGHT INTO NTO M19(UMGENI ROAD)-INTO
12.7	INTO NEV CONTINU ALONG TI TURN LEF CONTINU	E TAXI RANK AT EMSTHEBI VLANDA EXPRESS WAY (P1 E ALONG THE ROADP138, T HE ROAD TURNING RIGHT I FT NEAR THE OLD POST OF E PSAAING VUSUKUKHANY O UNTIL THE T-JUNCTION W	HENI ON M25/MR93, ALONG MR93 PAS 38), ALONG P138, TURING RIGHT AFT FURNING RIGHT AFTER PASSING EMA NTO OLD MACHOBENI ROAD, ALONG FICE BUILDING AND CONTINUE PASS A PRIMARY SCHOOL. AT THE T-JUNC /ITH M27 AND PROCEED TO EMTSHEE	ER PASSING EMASTEBHENI, ASTEBHISINI, CONTINUE OLD MACHOBENI ROAD, SING ZIMELENI STORE, TION WITH M27 AND
12.8	FROM TH CIRCLE, F TURNING NAMIBIA, NEWLANI KWAMAS CONTINU	E STARTING POINT AT EMT PROCEED STRAIGHT PASSI INTO F16 TREE ROAD, ALC CONTINUE ALONG AN UN-I DS EXPRESS WAY, ALONG HU HIGHWAY (M25), ALONG E ALONG THE OFF-RAMP T	IAMIBIA (INANDA): NAMIBIA TO DURBA SHEBHENI TAXI RANK ON M25/MR93, NG INANDA POLICE STATION, ALONG DNG F16 TREE ROAD, TURNING LEFT I VAMED ROAD, TURN RIGHT INTO F16 NEWLANDS EXPRESS WAY, INTO MR9 M25, TURN RIGHT INTO N2, ALONG N O THE INTERSECTION WITH M19 (UM UMGENI ROAD AND CONTINUE AS PE	ALONG MR93 AROUND THE FNEWLANDS EXPRESS WAY, INTO AN UN-NAMED ROAD TO TREE ROAD, RIGHT INTO 93, ALONG MR93, INTO N2, LEFT INTO M21 OFF-RAMP, GENI ROAD), LEFT INTO M19,

×	transport         Department:         Transport         Province of KwaZulu-Natal	GAZETTE LGKZNG44-2016- OCT REGION: ALL
12.9	1.9 INANDA GLEBE/NAMIBIA/MASTEBHINI/NONHLANHLA'S PLACE FROM EMTSHEBHENI TAXI RANK ON M25/MR93, ALONG THE M25, PAS NEWLANDS EXPRESS WAY (P138), PASSING INANDA POLICE STATION LEFT INTO BHEKUZULU DRIVE, ALONG BHEKUZULU DRIVE, TURN LE NAMIBIA AND RETURN TURNING TO BHEKUZULU DRIVE OR TURNING PASSING THE FIRST LEFT, TURNING LEFT JUST BEFORE ETHEMBENI UNTIL THE T-JUNCTION WITH BHEKUZULU DRIVE, TURN LEFT INTO B P138 AND PROCEED TO TAXI RANK IN EMTSHEBHENI ON M25/MR93.	V-(INTO EMASTEBHISINI OR TURN FT INTO A ROAD LEADING TO LEFT INTO ITHENDE DRIVE BUTCHERY, ALONG THIS ROAD
12.10	2. EMTSHEBHENI TO UMHLANGA ROCKS FROM EMTSHEBHENI TAXI RANK ON M25/MR93, ALONG MR93, INTO K ALONG THE M25, LEFT INTO THE N2, ALONG THE N2, LEFT INTO AN O INTO THE M41, ALONG THE M41, LEFT INTO AN OFF-RAMP TO UMHLA UMHLANGA ROCKS DRIVE, INTO LIGHTHOUSE ROAD, LEFT INTO TAN TAXI RANK ON TANAGER WAY.	OFF-RAMP TO THE M41, RIGHT ANGA ROCKS DRIVE, LEFT INTO
12.11	ROUTE 4 FROM ANY OF THE ABOVE ROUTES IN 1 TO DURBAN : VIA SPHAGHET INTO MR93, ALONG MR93, INTO KWAMASHU HIGHWAY (M25), ALONG ALONG THE N2, LEFT INTO THE N3 ON RAMP, ALONG THE N3, INTO O CENTENARY ROAD AND PROCEED TO CENTENARY ROAD TAXI RANK INTO SOLDIERS WAY AND PROCEED TO SOLDIERS WAY TAXI RANK A	M25 TURN RIGHT INTO THE N2, LD DUTCH ROAD – (LEFT INTO C) OR (INTO ALICE STREET, RIGHT
	RETURN ROUTES: 4.1.FROM CENTENARY ROAD TAXI RANK RETURN TO WESTERN FREEWAY, M3 AND RETURN TO STARTING POINT ALONG THE SAME ROUTE IN REVERSE. 4.2.FROM SOLDIERS WAY TAXI RANK INTO PINE STREET AND PROCEED TO THE WESTERN FREEWAY(N3)AND RETURN TO THE STARTING POINT AS IN 4.1.	
	5.FROM ANY OF THE ABOVE STARTING POINTS TO DURBAN : VIA NORTH COAST ROAD: INTO MR93, ALONG THE MR93, INTO KWAMASHU HIGHWAY (M25), ALONG M25, INTO NORTH COAST ROAD, INTO UMGENI ROAD AND CONTINUE AS PER (1.4) OR (1.5) ABOVE.	

X	transport         Department:         Transport         Province of KwaZulu-Natal	GAZETTE LGKZNG44-2016- OCT REGION: ALL			
12.12	ROUTE 2				
	2. EMTSHEBHENI TO UMHLANGA ROCKS				
	2.1. From Emtshebheni Taxi Rank on M25/MR93, along MR93, into KwaMashu Highway (M25), along the M25, left into the N2, along the N2, left into an off- ramp to the M41, right into the M41, along the M41, left into an off-ramp to Umhlanga Rocks Drive, left into Umhlanga Rocks Drive, into Lighthouse Road, left into Tanager Way to the approved Taxi Rank in Tanager Way.				
	RETURN ROUTE: UMHLANGA ROCKS TO EMTSHEBHENI				
	2.2. From an approved Taxi Rank in Tanager Way, along Tanager Way, right into Lag Lighthouse Road, into Umhlanga Rocks Drive, ALTERNATE 1 : right into the on-ramp left into the N2, along the N2, left into the off-ramp to KwaMashu Highway (M25), righ along M25, into MR93, and proceed to Emtshebheni Taxi Rank on M25/MR93.	to the M41, along the M41,			
	ALTERNATE 2 : Umhlanga Rocks Drive, right into Blackburn Road, right into North Coast Road, into K along the M25, into MR93 and proceed to Emtshebheni Taxi Rank on M25/MR93.	(waMashu Highway (M25),			
	RESTRICTION No setting down of passengers on Umhlanga Rocks Drive and Blackburn Road on re- dropped off only on forward leg.	turn leg, passengers to be			
12.13	1.10 PUTCO DEPORT TO DURBAN VIA MSHAYAZAFE				
	FROM EMTSHEBHENI TAXI RANK ON M25/MR93, ALONG M25, TURN RIGHT IN (OLD CASSIM STORE), PROCEED ALONG THAT ROAD, TURNING RIGHT BEFOI ALONG THE NARROW ROAD AND RETURN TURNING RIGHT INTO M25 AND PR (1.5) ABOVE.	RE DEPORT, PROCEED			
12.14	1.11 PUTCO DEPORT/SPORTS GROUND/SAWOTI				
	FROM EMTSHEBHENI TAXI RANK ON M25/MR93, ALONG M25, PASSING SHEMI MEMEORIAL/KwaMAWULA, TURN LEFT INTO A ROAD OPPOSITE THE ROAD LE PUTCO DEPORT, ALONG THIS ROAD TURNING LEFT JUST AFTER THE SPORT PASSING KwaSAWOTI, AT THE T-JUNCTION TURN RIGHT PROCEEDING UNTIL BECOMES WESTHAM DRIVE, TURN RIGHT PASSING THE SPORTS GROUND, T	ADING TO THE OLD S GROUND, CONTINEU THE T-JUNCTION WHICH			
12.15	ROUTE 3				
	3. RETURN ROUTES : DURBAN TO INANDA (EMTSHEBHENI TAXI RANK				
	3.1. FROM SOLDIERS WAY TAXI RANK :				
	RIGHT INTO FIELD STREET, INTO ALBERT STREET, INTO UMGENI ROAD (R102) INTO NORTH COAST ROAD, INTO KWAMASHU HIGHWAY (M25), INTO MR93 AND PROCEED TO EMTSHEBHENI TAXI RANK AND TO ANY OF THE STARTING POINTS MENTIONED IN THE FORWARD JOURNEY.				
	OR				
	3.2. RIGHT INTO FIELD STREET, LEFT INTO LEOPOLD STREET, INTO CANNON ALONG THE N3 (WEST BOUND ), INTO THE N2, ALONG THE N2, LEFT INTO KW ALONG THE M25AND PROCEED AS IN (1.4.) ABOVE IN REVERSE TO THE STAR	AMASHU HIGHWAY (M25),			

X	transport         Department:         Transport         Province of KwaZulu-Natal	GAZETTE LGKZNG44-2016- OCT REGION: ALL
12.16	3.3. FROM CENTENARY ROAD TAXI RANK:	
	RIGHT INTO MARKET ROAD, LEFT INTO ALICE STREET , LEFT INTO ALBERT : ROAD, INTO NORTH COAST ROAD, INTO KWAMASHU HIGHWAY (M25) INTO N EMTSHEBHENI TAXI RANK AND TO ANY OF THE STARTING POINTS MENTION JOURNEY IN REVERSE.	/193, PROCEED TO
	OR	
	3.4. RIGHT INTO MARKET ROAD, ALONG MARKET ROAD, RIGHT INTO LEOPOLD STREET, INTO CANONGATE ROAD, INTO THE N3 ALONG THE N3 (WEST BOUND), INTO THE N2 ALONG THE N2, LEFT INTO KWAMASHU HIGHWAY (M25), ALONG THE M25 AND PROCEED A IN (1.5) ABOVE IN REVERSE TO THE STARTING	
12.17	ROUTE 5 FROM ANY OF THE ABOVE STARTING POINTS TO DURBAN:VIA NORTH COAS Into MR93,along the MR93, into kwaMasuh Highway (M25)along M25,into North Co and continue as per (1.4)or(1.5)	

		<b>transport</b> Department: Transport Province of KwaZulu-Natal		GAZETTE LGKZNG44-2016- OCT REGION: ALL
1)	Application I	Number: APP0082189	2)	Gazette Number: LGKZNG44-2016-OCT
3)	Applicant: SI ID NO. 54101 Association:		4)	Applicant Address: PO BOX 40420 REDHILL 4071
5)	Existing Lice ID NO. 52071	ence Holder: RT DLAMINI 55581081	6)	Existing Licence Holder Address: 34 KARATEEN GARDEN NEWLANDS EAST KWAZULU NATAL KWA-ZULU NATAL 4039
7)		ication: DECEASED TRANSFER	8)	Operating Licence Number: LKNKZN0153758
9)			10)	1 X 15 (SEATED) + 0 (STANDING)
,				
12.1	FROM EM TURNING INTO MRS LEFT INTO SEA COW	93, ALONG MR93, INTO KwaMASHU HIGHW O INANDA ROAD(M21)OFF-RAMP, LEFT INT	TIKWI AY(M2 TINTC	MR93, AROUND THE CIRCLE, PROCEED E(SS), AND RETURN ALONG M27, TURN LEFT 25), ALONG M25, RIGHT INTO N2, ALONG N2, INANDA ROAD, ALONG INANDA ROAD, INTO 9, INTO UMGENI ROAD, AND CONTINUE AS PER
12.2	FROM EM ALONG M RETURN (M25),ALC ROAD, AL	27, PASSING HLOLOHOLO AND PROCEED TO M27, ALONG M27, LEFT INTO MR93, AL DNG M25, RIGHT INTO THE N2,LEFT INTO I	ALON ONG N NAND ROAI	ID THE CIRCLE, TURNING RIGHT INTO M27, IG ALONG ROAD TO NYONI THWELENYE, AND MR93, INTO MR936, INTO KwaMASHU HIGHWAY A ROAD(M21) OFF-RAMP, LEFT INTO INANDA D, RIGHT INTO NORTH COAST ROAD, INTO W.
12.3	NGOQOK FROM TH CIRCLE, T HIGHWAY RAMP, LE SOLDIER'	FURNING RIGHT INTO M27, ALONG M27, LE 7(M25), TURN RIGHT INTO N2, ALONG THE IFT INTO M21, INTO SEA COW LAKE ROAD IS WAY AND PROCEED TO SOLDIER'S WAY	eft in N2, Ti , Righ ( Taxi	IK ON MR25/MR93,ALONG MR93 AROUND THE TO MR93/M25, ALONG M25, INTO KwaMASHU JRN LEFT INTO THE M21 (INANDA ROAD)OFF- IT INTO NORTH COAST ROAD, -(INTO RANK), OR (RIGHT INTO LEOPOLD STREET, D AND PROCEED TO CENTENARY ROAD TAXI
12.4	FROM TH CIRCLE, F (D138), AI (ETHEMB NEWLANI RETURN (M25), AL ROAD), A NORTH C	PROCEED STRAIGHT PASSING INANDA PC ONG NEWLANDS EXPRESS WAY, TURNIN ENI)STORE TO EMEPHENI AND RETURN A DS EXPRESS WAY, PROCEED ALONG NEW ALONG NEWLANDS EXPRESS WAY, INTO I ONG M25, RIGHT INTO N2, ALONG N2,LEFT LONG M21, INTO SEA COW LAKE ROAD, R	KI RAN DLICE IG LEF LONG /LAND MR93, FINTC IGHT I FF-RA	IK ON M25/MR93, ALONG MR93,AROUND THE STATION, ALONG NEWLANDS EXPRESS WAY T INTO DALMENY ROAD, CONTINUE PASSING DALMENNY ROAD, TURNING LEFT INTO S EXPRESS WAY TO GWALA'S HOUSE AND ALONG MR93, INTO KWAMASHU HIGHWAY M25 OFF-RAMP,-(LEFT INTO M21 (INANDA NTO NORTH COAST ROAD, RIGHT INTO MP, TURN LEFT INTO M19(UMGENI ROAD)-INTO
12.5	FROM TH INTO NEV CONTINU ALONG TI TURN LEF CONTINU	E TAXI RANK AT EMSTHEBHENI ON M25/M VLANDA EXPRESS WAY (P138), ALONG P1 E ALONG THE ROADP138, TURNING RIGH HE ROAD TURNING RIGHT INTO OLD MACI T NEAR THE OLD POST OFFICE BUILDING E PSAAING VUSUKUKHANYA PRIMARY SC D UNTIL THE T-JUNCTION WITH M27 AND F	38, TU T AFT HOBE G AND HOOL	NI ROAD, ALONG OLD MACHÓBENI ROAD, CONTINUE PASSING ZIMELENI STORE, AT THE T-JUNCTION WITH M27 AND

		<b>transport</b> Department: Transport Province of KwaZulu-Natal		GAZETTE LGKZNG44-2016- OCT REGION: ALL
12.6	FROM TH CIRCLE, F TURNING NAMIBIA, NEWLANI KWAMASI CONTINU	E STARTING POINT AT EMT PROCEED STRAIGHT PASSII INTO F16 TREE ROAD, ALO CONTINUE ALONG AN UN-N DS EXPRESS WAY, ALONG N HU HIGHWAY (M25), ALONG E ALONG THE OFF-RAMP TO	AMIBIA (INANDA): NAMIBIA TO DURBAN SHEBHENI TAXI RANK ON M25/MR93, A NG INANDA POLICE STATION, ALONG N NG F16 TREE ROAD, TURNING LEFT IN IAMED ROAD, TURN RIGHT INTO F16 T NEWLANDS EXPRESS WAY, INTO MR93 M25, TURN RIGHT INTO N2, ALONG N2 O THE INTERSECTION WITH M19 (UMG JMGENI ROAD AND CONTINUE AS PER	LONG MR93 AROUND THE NEWLANDS EXPRESS WAY, ITO AN UN-NAMED ROAD TO REE ROAD, RIGHT INTO 3, ALONG MR93, INTO 2, LEFT INTO M21 OFF-RAMP, ENI ROAD), LEFT INTO M19,
12.7	FROM EM ALONG TI INTO THE UMHLANC	HE M25, LEFT INTO THE N2, M41, ALONG THE M41, LEF	CKS M25/MR93, ALONG MR93, INTO KwaMA ALONG THE N2, LEFT INTO AN OFF-RA T INTO AN OFF-RAMP TO UMHLANGA HTHOUSE ROAD, LEFT INTO TANAGER	MP TO THE M41, RIGHT ROCKS DRIVE, LEFT INTO
12.8	FROM EM (OLD CAS	SIM STORE), PROCEED ALC HE NARROW ROAD AND RE	A MSHAYAZAFE M25/MR93, ALONG M25, TURN RIGHT DNG THAT ROAD, TURNING RIGHT BEF TURN TURNING RIGHT INTO M25 AND	ORE DEPORT, PROCEED

1		<b>transport</b> Department: Transport Province of KwaZulu-Natal		GAZETTE LGKZNG44-2016- OCT REGION: ALL
1)	Application N	Number: APP0082197	2)	Gazette Number: LGKZNG44-2016-OCT
3)	Applicant: T ID NO. 72070 Association:		4)	Applicant Address: PO BOX 1851 NONGOMA 3950
5)	Existing Lice ID NO. NOT A	nce Holder: NOT APPLICABLE APPLICABLE	6)	Existing Licence Holder Address: NOT APPLICABLE
7)	Type of appli	cation: NEW OPERATING LICENCE	8)	Operating Licence Number: NOTAVAILABLE
9)	Vehicle Type	: OTHER	10)	1 X 0 (SEATED)
11)	Region: ZUL	ULAND		
12.1	FROM GU	DU AREA IN KWANONGOMA TO MCH	IITHEKI HIG	H SCHOOL AND RETURN THE SAME ROUTE.

		<b>transport</b> Department: Transport Province of KwaZulu-Natal		GAZETTE LGKZNG44-2016- OCT		
				REGION: ALL		
1)	Application I	Number: APP0082211	2)	Gazette Number: LGKZNG44-2016-OCT		
3)	Applicant: SI ID NO. 54101 Association:		4)	Applicant Address: PO BOX 40420 REDHILL 4071		
5)	Existing Lice ID NO. 52071	ence Holder: RT DLAMINI 55581081	6)	Existing Licence Holder Address: 34 KARATEEN GARDEN NEWLANDS EAST KWAZULU NATAL KWA-ZULU NATAL 4039		
7)	Type of appl	ication: DECEASED TRANSFER	8)	Operating Licence Number: LKNKZN0153580		
9)	Vehicle Type	: NOT AVAILABLE	10)	1 X 15 (SEATED) + 0 (STANDING)		
11)	Region: GRE	ATER NORTH				
	2.1 1.MTSEBHENI TO DURBAN VIA EKUKHANYENI 1.1EKUKHANYENI TO DURBAN FROM EMTSHEBHENI TAXI RANK(DESPATCHING POINT)ONM25/MR93, ALONG MR93, AROUND THA CIRCLE, PROCEED AND TURNING RIGHT INTO M27, ALONG M27 AND PROCEED INTO EKUKHANYENI, RETURN ALONG M27, TURNING LEFT INTO MR93, ALONG MR93, INTO KwaMASHU HIGHWAY(M25), ALONG M25, RIGHT INTO N2, ALONG THE N2, TURNING LEFT AT THE OFF-RAMP TO M21(INANDA ROAD), LEFT INTO INANDA ROAD, INTO SEA COW LAKE ROAD, RIGHT INTO NORTH COAST ROAD, INTO UMGENI ROAD AND CONTINUE AS PER(1.4)OR(1.5)BELOW, PICKING UP AND DROPPING OFF EN ROUTE.					
12.2	FROM EM TURNING INTO MRS LEFT INT SEA COW	93, ALONG MR93, INTO KwaMASHU HIGHW O INANDA ROAD(M21)OFF-RAMP, LEFT IN	(TIKWE AY(M2 T INTO	MR93, AROUND THE CIRCLE, PROCEED E(SS), AND RETURN ALONG M27, TURN LEFT 25), ALONG M25, RIGHT INTO N2, ALONG N2, INANDA ROAD, ALONG INANDA ROAD, INTO 9, INTO UMGENI ROAD, AND CONTINUE AS PER		
12.3	2.3 1.3 NYONI THWELENYE TO DURBAN FROM EMTSHEBHENI TAXI RANK ON MR25/MR93, AROUND THE CIRCLE, TURNING RIGHT INTO M27, ALONG M27, PASSING HLOLOHOLO AND PROCEED ALONG ALONG ROAD TO NYONI THWELENYE, AND RETURN TO M27, ALONG M27, LEFT INTO MR93, ALONG MR93, INTO MR936, INTO KwaMASHU HIGHWAY (M25),ALONG M25, RIGHT INTO THE N2,LEFT INTO INANDA ROAD(M21) OFF-RAMP, LEFT INTO INANDA ROAD, ALONG INANDA ROAD, INTO SEA COW LAKE ROAD, RIGHT INTO NORTH COAST ROAD, INTO UMGENI ROAD AND CONTINUE AS PER(1.4)OR (1.5) BELOW.					
12.4	NGOQOK FROM TH CIRCLE, <sup>-</sup> HIGHWAY RAMP, LE SOLDIER	FURNING RIGHT INTO M27, ALONG M27, LE 7(M25), TURN RIGHT INTO N2, ALONG THE EFT INTO M21, INTO SEA COW LAKE ROAD 'S WAY AND PROCEED TO SOLDIER'S WA'	EFT IN N2, TU , RIGH Y TAXI	IK ON MR25/MR93,ALONG MR93 AROUND THE TO MR93/M25, ALONG M25, INTO KwaMASHU JRN LEFT INTO THE M21 (INANDA ROAD)OFF- IT INTO NORTH COAST ROAD, -(INTO RANK), OR (RIGHT INTO LEOPOLD STREET, O AND PROCEED TO CENTENARY ROAD TAXI		

X		<b>transport</b> Department: Transport <b>Province of KwaZulu-</b>	Natal		GAZETTE LGKZNG44-2016- OCT REGION: ALL
12.5	CONGO T FROM TH CIRCLE, T PROCEEL TURN LEF (R12), INT (RIGHT IN	URNING RIGHT INTO N TO CONGO AND RET T INTO MR93, ALONG O UMGENI ROAD,-(INT	EMSTHEBHENI TAXI F 127, ALONG M27, TURI JRN ALONG THE SAM MR93, INTO KwaMASH O SOLDIER'S WAY AN RIGHT INTO WARWIC	NING RIGHT INTO UN-NA E ROUTE TURNING LEF U HIGHWAY (M25), INTC	F INTO M27, ALONG M27, NORTH COAST ROAD R'S WAY TAXI RANK), OR
	INTO BAY SOLDIER' SOLDIER' OR SOLDIER' RIGHT IN' RANK. OR SOLDIER' INTO WAF	ROAD,-(LEFT INTO ARG TERRACE, RIGHT INTO QI S WAY, RIGHT INTO QI S WAY TAXI RANK). S WAY,RIGHT INTO QL TO WARWICK AVENUE S WAY, RIGHT INTO PI	D STANGER STREET, I JEEN STREET, RIGHT EEN STREET, INTO RI INTO CENTENARY RO NE STREET, INTO RUS	SEL STREET, LEFT INTO	ROAD, LEFT INTO D PROCEED TO
		TO LEOPOLD STREET, DIER'S WAY AND PRO		KAVENUE, RIGHT INTO / /AY TAXI RANK.	ALICE STREET, RIGHT
12.6	FROM TH CIRCLE, F (D138), AI (ETHEMB NEWLANI RETURN (M25), AL ROAD), A NORTH C UMGENI F	E STARTING POINT AT PROCEED STRAIGHT P LONG NEWLANDS EXP ENI)STORE TO EMEPH DS EXPRESS WAY, PRO ALONG NEWLANDS EX DNG M25, RIGHT INTO LONG M21, INTO SEA C OAST ROAD OR PROC ROAD (R102), ALONG U	EMSTHABHENI TÀXI F ASSING INANDA POLIO RESS WAY, TURNING ENI AND RETURN ALC DCEED ALONG NEWLA PRESS WAY, INTO MR N2, ALONG N2,LEFT IN COW LAKE ROAD, RIGH EED ALONG THE OFF- MGENI ROAD, AND CO	CE STATION, ALONG NE LEFT INTO DALMENY RO NG DALMENNY ROAD, 1 NDS EXPRESS WAY TO 93, ALONG MR93, INTO ITO M25 OFF-RAMP,-(LE IT INTO NORTH COAST RAMP, TURN LEFT INTO NTINUE AS PER (1.4) O	GWALA'S HOUSE AND KWAMASHU HIGHWAY FT INTO M21 (INANDA ROAD, RIGHT INTO M19(UMGENI ROAD)-INTO
12.7	FROM TH CIRCLE, F TURNING NAMIBIA, NEWLANI KWAMAS CONTINU	PROCEED STRAIGHT P INTO F16 TREE ROAD CONTINUE ALONG AN DS EXPRESS WAY, ALC HU HIGHWAY (M25), AL E ALONG THE OFF-RAI	EMTSHEBHENI TAXI F ASSING INANDA POLIO ALONG F16 TREE RO UN-NAMED ROAD, TU NG NEWLANDS EXPR ONG M25, TURN RIGH MP TO THE INTERSEC	XANK ON M25/MR93, ALC CE STATION, ALONG NE AD, TURNING LEFT INTO RN RIGHT INTO F16 TRE ESS WAY, INTO MR93, A T INTO N2, ALONG N2, L	LONG MR93, INTO EFT INTO M21 OFF-RAMP, II ROAD), LEFT INTO M19,
12.8	FROM EM ALONG T INTO THE UMHLANG	HE M25, LEFT INTO THI M41, ALONG THE M41	( ON M25/MR93, ALON E N2, ALONG THE N2, I LEFT INTO AN OFF-R	G MR93, INTO KwaMASH LEFT INTO AN OFF-RAM AMP TO UMHLANGA RC LEFT INTO TANAGER W	P TO THE M41, RIGHT DCKS DRIVE, LEFT INTO

	transport         Department:         Transport         Province of KwaZulu-Natal	GAZETTE LGKZNG44-2016- OCT REGION: ALL		
12.9	ROUTE 4			
	FROM ANY OF THE ABOVE ROUTES IN 1 TO DURBAN : VIA SPHAGH INTO MR93, ALONG MR93, INTO KWAMASHU HIGHWAY (M25), ALON ALONG THE N2, LEFT INTO THE N3 ON RAMP, ALONG THE N3, INTO CENTENARY ROAD AND PROCEED TO CENTENARY ROAD TAXI RAN INTO SOLDIERS WAY AND PROCEED TO SOLDIERS WAY TAXI RAN	NG M25 TURN RIGHT INTO THE N2, OOLD DUTCH ROAD – (LEFT INTO NK) OR (INTO ALICE STREET, RIGHT		
	RETURN ROUTES:			
	<ul> <li>4.1.FROM CENTENARY ROAD TAXI RANK RETURN TO WESTERN FREEWAY, M3 AND RETURN TO STARTING POINT ALONG THE SAME ROUTE IN REVERSE.</li> <li>4.2.FROM SOLDIERS WAY TAXI RANK INTO PINE STREET AND PROCEED TO THE WESTERN FREEWAY(N3)AND RETURN TO THE STARTING POINT AS IN 4.1.</li> </ul>			
	5.FROM ANY OF THE ABOVE STARTING POINTS TO DURBAN : VIA NORTH COAST ROAD: INTO MR93, ALONG THE MR93, INTO KWAMASHU HIGHWAY (M25), ALONG M25, INTO NORTH COAST ROAD, INTO UMGENI ROAD AND CONTINUE AS PER (1.4) OR (1.5) ABOVE.			
12.10	ROUTE 2			
	2. EMTSHEBHENI TO UMHLANGA ROCKS			
	2.1. From Emtshebheni Taxi Rank on M25/MR93, along MR93, into Kwal Highway (M25), along the M25, left into the N2, along the N2, left into an ramp to the M41, right into the M41, along the M41, left into an off-ramp to Umhlanga Rocks Drive, left into Umhlanga Rocks Drive, into Lighthouse Road, left into Tanager Way to the approved Taxi Rank in Tanager Way.	off- to		
	RETURN ROUTE: UMHLANGA ROCKS TO EMTSHEBHENI			
	2.2. From an approved Taxi Rank in Tanager Way, along Tanager Way, ri Lighthouse Road, into Umhlanga Rocks Drive, ALTERNATE 1 : right into left into the N2, along the N2, left into the off-ramp to KwaMashu Highway along M25, into MR93, and proceed to Emtshebheni Taxi Rank on M25/M	the on-ramp to the M41, along the M41, / (M25), right into KwaMashu Highway,		
	ALTERNATE 2 : Umhlanga Rocks Drive, right into Blackburn Road, right into North Coast Road, into KwaMashu Highway (M25), along the M25, into MR93 and proceed to Emtshebheni Taxi Rank on M25/MR93.			
	RESTRICTION No setting down of passengers on Umhlanga Rocks Drive and Blackburn dropped off only on forward leg.	Road on return leg, passengers to be		
12.11	1.10 PUTCO DEPORT TO DURBAN VIA MSHAYAZAFE			
	FROM EMTSHEBHENI TAXI RANK ON M25/MR93, ALONG M25, TURN (OLD CASSIM STORE), PROCEED ALONG THAT ROAD, TURNING RIG ALONG THE NARROW ROAD AND RETURN TURNING RIGHT INTO M (1.5) ABOVE.	GHT BEFORE DEPORT, PROCEED		
12.12	1.11 PUTCO DEPORT/SPORTS GROUND/SAWOTI			
	FROM EMTSHEBHENI TAXI RANK ON M25/MR93, ALONG M25, PASS MEMEORIAL/KwaMAWULA, TURN LEFT INTO A ROAD OPPOSITE TH PUTCO DEPORT, ALONG THIS ROAD TURNING LEFT JUST AFTER T PASSING KwaSAWOTI, AT THE T-JUNCTION TURN RIGHT PROCEED BECOMES WESTHAM DRIVE, TURN RIGHT PASSING THE SPORTS O	IE ROAD LEADING TO THE OLD THE SPORTS GROUND, CONTINEU DING UNTIL THE T-JUNCTION WHICH		

	transport Department: Transport Province of KwaZulu-Natal		GAZETTE LGKZNG44-2016- OCT REGION: ALL
12.13	ROUTE 3		
	3. RETURN ROUTES : DURBAN TO INA RANK	NDA (EMTSHEBHENI TAXI	
	3.1. FROM SOLDIERS WAY TAXI RANK	:	
	RIGHT INTO FIELD STREET, INTO ALB ROAD, INTO KWAMASHU HIGHWAY (N AND TO ANY OF THE STARTING POIN	125), INTO MR93 AND PROCEED TO ÈN	MTSHEBHENI TAXI RANK
	OR		
	3.2. RIGHT INTO FIELD STREET, LEFT ALONG THE N3 (WEST BOUND ), INTC ALONG THE M25AND PROCEED AS IN	THE N2, ALONG THE N2, LEFT INTO K	(WAMASHU HIGHWAY (M25),
12.14	3.3. FROM CENTENARY ROAD TAXI R	ANK:	
	RIGHT INTO MARKET ROAD, LEFT INT ROAD, INTO NORTH COAST ROAD, IN EMTSHEBHENI TAXI RANK AND TO AN JOURNEY IN REVERSE.	TO KWAMASHU HIGHWAY (M25) INTO	M93, PROCEED TO
	OR		
	THE N3 (WEST BOUND), INTO TH	GATE ROAD, INTO THE N3 ALONG E N2 ALONG THE N2, LEFT INTO ONG THE M25 AND PROCEED A IN	
12.15	ROUTE 5 FROM ANY OF THE ABOVE STARTING Into MR93,along the MR93, into kwaMas and continue as per (1.4)or(1.5)		

		transport Department: Transport Province of KwaZulu-Natal		GAZETTE LGKZNG44-2016- OCT REGION: ALL	
1)	Application	Number: APP0082222	2)	Gazette Number: LGKZNG44-2016-OCT	
3)	ID NO. 72010	E NYATHIKAZI 035824082 : IKHWEZI LOCAL AND LONG DISTANCE TA	4)	<b>Applicant Address:</b> PO BOX 1949 PONGOLA	
5)		ence Holder: NOT APPLICABLE APPLICABLE	6)	3170 Existing Licence Holder Address: NOT APPLICABLE	
7)	Type of appl	ication: NEW OPERATING LICENCE	8)	Operating Licence Number: LKNKZN0143070	
9)	Vehicle Type	e: MINIBUS	10)	1 X 15 (SEATED) + 0 (STANDING)	
11)	Region: ZUL	ULAND			
12.1	From Pon Kinross, L		rocee	etief, Ermelo, join N17,proceed to Bethal, Trichardt, d to M1, turn left into Rissik Street , turn right into Rank No-2 and return	
12.2	<ul> <li>APPROVED DETAILED ROUTE DESCRIPTION IKHWEZI LOCAL &amp; LONG DISTANCE TAXI ASSOCIATION</li> <li>NCONTSHANE TO PONGOLA From Ncotshane Taxi Rank B turn right to P343, proceed to Onverwacht Road, and turn right proceed to Naude Street; turn right into Pongola Taxi Rank and return.</li> </ul>				
12.3		DLA TO OVERWATCH ngola Taxi Rank, turn left join Naude Street, tur	n righ	to Onverwacht and return.	
12.4		DLA TO PONGOLA SUGAR MILL ngola Taxi Rank, turn left join N2, proceed and	turn ri	ght to Pongola Sugar Mill and return	
12.5	<ul> <li>A. PONGOLA TO KWANGWANASE</li> <li>From Pongola Taxi Rank, join N2 to Golela Crossing, turn left proceed to Golela Boarder Post and return to the Crossing, turn left join N2, proceed to Inkonkoni Crossing (Jozini Turn off), turn left joining Jozini Road and proceed to Jozini Town, proceed to Kwaskiiemelele Cross, turn right into Manguzi Road and proceed into Kwanganase Taxi Rank and return.</li> </ul>				
12.6	From Png	DLA TO NONGOMA gola Taxi Rank, turn left into N2 and right into R I proceed into Ulundi City Complex Taxi Rank a		roceed to Magudu Town and proceed to Nongoma turn.	
12.7	From Por proceed to	DLA TO VRYHEID ngola Taxi Rank turn left into N2 and right to R6 o Vryheid, R69, turn into Church Street in Vryh treet and proceed to Vryheid Taxi Rank and ret	ieid, tu	oceed to Magudu Town and turn right to R60 and rn right into Cicil Emme Street, turn left into	

		<b>transport</b> Department: Transport <b>Province of KwaZulu-Natal</b>		GAZETTE LGKZNG44-2016- OCT REGION: ALL
12.8	From Por on N2, lea	iving the N2 at Mount Edgecon	and along N2, to Gogela, proceed to nbe, join and proceed along R67, turr s, proceed to Umgeni Road and turn	n right at the First Intersection to
12.9	From Por Paulpiette		N2, proceed and turn left join Commu turn right into R34, proceed and turn I Taxi Rank and return.	
12.10	From Por Vryheid, B R74, turn	Bloodriver, Dundee, join R68 a left into N3, proceed to Estcou	N2, proceed to Commondale, turn le nd proceed to N11, turn left into First t, Mooiriver, Howick, proceed and tu City and proceed to Church Street ar	Robots and proceed, turn right into rn off to Greytown Road, turn right
12.11	1	OLA TO PEIT RETIEF ngola Taxi Rank, turn right into	N2, proceed to Piet Retief, turn left ir	nto Piet Retief Taxi Rank and return

		transport Department: Transport Province of KwaZulu-Natal		GAZETTE LGKZNG44-2016- OCT REGION: ALL
1)	Application N	lumber: APP0082230	2)	Gazette Number: LGKZNG44-2016-OCT
3)	Applicant: M ID NO. 68062 Association:		4)	Applicant Address: P O BOX 9771 VRYHEID KWAZULU-NATAL 3100
5)	Existing Lice ID NO. NOT A	nce Holder: NOT APPLICABLE PPLICABLE	6)	Existing Licence Holder Address: NOT APPLICABLE
7)	Type of appli	cation: NEW OPERATING LICENCE	8)	Operating Licence Number: NOTAVAILABLE
9)	Vehicle Type	: METERED TAXI	10)	1 X 0-8 (SEATED) + 0 (STANDING)
11)	Region: ZULU	JLAND		
12.1	FROM 941 KILOMET	NTUSI STREET TO THE PICK UP POIR	NTS ARRA	NGED AND WITHIN A RADIUS OF 50

		<b>transport</b> Department: Transport <b>Province of KwaZulu-Natal</b>		GAZETTE LGKZNG44-2016- OCT REGION: ALL
1)	Application	Number: APP0082240	2)	Gazette Number: LGKZNG44-2016-OCT
3)	Applicant: K ID NO. 81120	P MADONDO	4)	Applicant Address: P O BOX 2617 LADYSMITH KWAZULU-NATAL 3370
5)	Existing Lice ID NO. 63032	ence Holder: MV MADLALA 225607086	6)	Existing Licence Holder Address: P.O. BOX 4637 EZAKHENI LADYSMITH KWA-ZULU NATAL 3381
7)	Type of appl	ication: NORMAL TRANSFER	8)	Operating Licence Number: LKNKZN019470
9)	Vehicle Type	: NOT AVAILABLE	10)	1 X 15 (SEATED) + 0 (STANDING)
11)	Region: UTH	IUKELA		
	along Mos OR From Sec Madiba S	ses Madiba, turn right into Rholihlanhla Road, tion "E" Supermarket, Chief Albert Luthuli Stro treet, turn left into P333 Road, along P333 Ro	along F eet, turr bad, into	n right into Moses Madiba Street, along Moses o Pieters Industrial Area
12.2	Inbound: From App proceed w left into R Keate Stre turn left in OR From Hari Lyell Street Outbound From Lyel Street, int load, proc offload an OR From Lyel into Port F passenge	vith Watersmeet Road, to Peace Town, off loa 103 Harrismith Road, along Harrismith Road, eet, proceed into Alexandra Street, along Alex to Lyell Street Taxi Rank rismith Road into King Street along King Street et Taxi Rank I: Il Street Taxi Rank, turn left into Queen Street o Port Road, into Harrismith Road, into R103, eed into Watersmeet Road into Gcizela off lo d load Il Street Taxi Rank, turn left into Queen Street Road into Harrismith Road, into R103, turn rig	et Road ad pass turn lef kandra s et, turn l t, left int t, turn rig ad and t, along ht Wate ela, off l	, load, Hlathini load, Gcabhane load, Gcizela load, engers and proceed with Watersmeet Road, turn t into Port Road, along Port Road turn left into Street, turn right into Lyell Street, along Lyell Street, left Lyell Street, along Lyell Street, turn right into to Lyell Street, along Lyell Street, turn right into King th into Watersmeet Road, proceed to Peacetown load into Gcabhane off load and load, to Hlathini Queen Street, turn left into Keat Street, turn right

	transport         Department:         Transport         Province of KwaZulu-Natal	GAZETTE LGKZNG44-2016- OCT REGION: ALL
12.3	11.LADYSMITH TO WEENEN	
	Inbound: From Lyell Street Taxi Rank, turn left into Queen Street, turn left into Lyell Street N11, along N11, into R103, proceed along R103, turn left into R74, proceed a Pretorius Street, turn left into Retirf Street, turn left into Valley Street Taxi Ran Outbound:	long R74, turn left into Andries
	From Weenen Taxi Rank in Valley Street, turn left into Boshoff Street, turn left right into R74, proceed and turn right into R103, proceed into R103, turn left ir into Lyell Street Taxi Rank in Ladysmith.	
12.4	14.LADYSMITH TO HARRISMITH	
	Inbound: From Lyell Street Taxi Rank, turn left into Queen Street, turn left into Keates S from Lyell Street Taxi Rank, turn left into Queen Street, turn left into Lyell Stre King Street, into Port Road, into Harrismith Road R103, proceed along Harrisr Road R103, into Harrismith Taxi Rank in Marcleechnia Street	et, turn right into King Street, along
	Outbound: From Harrismith Taxi Rank in Marchechnia Street corner, Garvode Street, into proceed along Harrismith Road R103, into Port Road, into King Street, along I Street Rank	
12.5	15.LADYSMITH TO QWAQWA	
	Inbound From Lyell Street Taxi Rank, turn left into Queen Street, turn left into Deate St into Harrismith R103, along Harrismith R103 Road, into R527 proceed R527, Qwaqwa, proceed along Mamloot Street into Phuthaditshaba Corner Mamdoi Rank in Qwaqwa	turn left into Momloot Street
	Outbound From Approved Taxi Rank in Phuthaditshaba, corner Mamdoi Street and Mote turn right into R527 Road, proceed along R527 Road, into Marckechnia Street proceed along Harrismith R103, into Port Road, into King Street, turn left into Street Taxi Rank	t, into Harrismith Road R103,
12.6	16.LADYSMITH TO BERGVILLE	
	Inbound: From Lyell Street Taxi Rank, turn left into Lyell Street, along Lyell Street, turn into R616, proceed along R616, turn left into R74, turn left into Kingsway Stree left into West Street, along West Street, turn left into Approved Taxi Rank in B	et, turn right into South Street, turn
	Outbound: From Approved Taxi Rank in Bergville, into High Street, turn right into Shawat turn left into Kingsway Street, turn right into R74, turn right into R616, proceed turn left into N11, into Lyell Street, turn right into Lyell Street Taxi Rank	

X	transport         Department:         Transport         Province of KwaZulu-Natal	GAZETTE LGKZNG44-2016- OCT REGION: ALL
12.7	17. LADYSMITH TO WINTERTON	
	Inbound: From Lyell Street Taxi Rank turn left into Queen Street, turn left into Lyell Street, along N11, turn right into R616 proceed along R616 turn left into Winterton Road R74 and turn right into Winterton Taxi Rank.	
	Outbound: From Winterton Taxi Rank turn left into R74, turn rightintoR600 proceed along R6 into R103 turn left into N11 and proceed along N11 and turn into Lyell Street unti	
12.8	18. LADYSMITH TO GREYTOWN	
	Inbound: From Lyell Street Taxi Rank turn left into Queen Street, turn into Lyell Street, turn N11 and into R103 and turn left into R74 into Muden Road and turn right into Be Taxi Rank in Greytown.	
	Outbound: From Umhlangeni Taxi Rank turn right into Bell Street, turn left into Muden Road and turn into R74 turn right into R103 proceed along R103 and turn left into N11 Lyell Street Taxi Rank.	
12.9	19.LADYSMITH TO NEWCASTLE	
	Inbound: From Lyell Street Taxi Rank turn left into Queen Street, turn into Lyell Street, turn Crawshaw Road turn into Newcastle Road into N11 and proceed along Newcastl Atten Street and turn into Kirkland Street turn right into Newcastle Rank inot the t	e Road N11 and turn left into
	Outbound: From Newcastle Taxi Rank in Terminus Street and turn left into Kirkland Street, t right into Newcastle Road N11. Proceed along Newcastle Road N11 turn right into Thompson Road into Illing Road and drop and turn right into Alfred Street and tur Lyell Street Taxi Rank.	to Thompson Road along



## transport

Department: Transport **Province of KwaZulu-Natal** 



**REGION: ALL** 

12.10

CONDITIONS/RESTRICTIONS

1. Passengers may be picked up and/or set down only at designated Taxi Rank or Taxi Stop, which shall exclude Bus Stops.

2. On the inbound trip to Durban, Newcastle, Dundee, Colenso, Greytown no passengers may be picked up enroute from leaving the magisterial of Klipriver until reaching the destination rank.

3. On the return trip to KKlipriver, no passengers may be set down until reaching the Magisterial District of Klipriver.

4. Entry or ranking on private property is not permitted without permission of the Landlord, a copy of which must be supplied to the Board before issue operating licence.

5. Without having entered into an agreement with other operators on a common route, as contemplated by section 88 (2) (B) of Act 22 of 2000, the picking up or setting down of passengers on such route is not permitted. A copy of such agreement must be supplied to the Board.

6. At ranks, whether on -street or off-street, only the taxis that can be accommodated in the demarcated area may occupy the rank, excess vehicles must hold elsewhere at designated holding areas.

7. Rank permits or letters of authority must be produced in respect of all ranks in municipal arrears, in particular major towns and cities.

8. The allocation of any route or portion of a route is subject to the condition that it has been approved and allocated in good faith and that such route will be invalid should it transpire that the route or portion thereof will, or has caused conflict due to it having been approved based on incorrect or false information supplied to the Board or as a result of an error. In such instance the operating licence must be returned to the Board for correction.

9. The vehicle must be covered by motor vehicle insurance as well as personal liability insurance.

		<b>transport</b> Department: Transport <b>Province of KwaZulu-Natal</b>		GAZETTE LGKZNG44-2016- OCT REGION: ALL
1)	Application	Number: APP0082241	2)	Gazette Number: LGKZNG44-2016-OCT
3)	ID NO. 60041	UMZIMKULU UNCEDO SERVICE TAXI	4)	Applicant Address: P.O. BOX 135 UMZIMKULU KWA-ZULU NATAL 3297
5)	Existing Lice ID NO. NOT	ence Holder: NOT APPLICABLE APPLICABLE	6)	Existing Licence Holder Address: NOT APPLICABLE
7)	Type of appl	ication: NEW OPERATING LICENCE	8)	Operating Licence Number: LKNKZN0141969
9)	Vehicle Type	e: MINIBUS	10)	1 X 15 (SEATED) + 0 (STANDING)
11)	Region: SISC	ONKE		
	From Um Road turn join N3 pr proceed a to Warde Taxi Rank proceed ji join Devill turn left jo Street pro Johannes	left left and join Chief Albert Luthuli Street pro oceed and pass Howick,Mooi River proceed a and pass Mentrose proceed join N5 turn right to n proceed and pass Villiers Joll Plaza proceed to There are drop-offs and join N3 proceed and pinharrow Road through Commisioner street p	o proce oceed ju nd pas o Harris and p turn le roceed ate) Se Street th in Wan	eed and Richmond proceed and join Alexander oin Howick Road join N3proceed join Howick Road is Tugela Plaza proceedf and pass Vanreneen smith Taxi Rank,there are drop-offs proceed join N3 ass Hildelburg proceed and turn left to Volsrorus ft join M2 turn left to Citydeep. there are drop-offs I and turn right join Rissik Street proceed turn right elby,Martin street.there are drop-offs proceed and here are drop-offs proceed turn left join Rissik iderers Street proceed and turn left to
12.2	DEPARTU From Um Location p		desdal oceed	
12.3	DEPARTU From Um: Road Tho Road join join N5 pa	JRE FROM:UMZIMKULU TO DESTINATION: zimkulu Taxi Rank turn left join proceed pass I rnville proceed and join Alexander Road turn I N3 proceed Howick,Mooi River pass Tugela T iss Harrismith proceed and pass Kerstel,Bethle Viljoeskroon proceed join R30 turn right join M	xopo p eft join <sup>-</sup> oll Pla ehem,t	rocedd pass Richmond proceed and pass Umlaas Chief Albert Luthuli Street proceed and join Howick za proceed and pass Vanreneen pass Mentrose
12.4	DEPARTU From Um2 proceed a	JRE FROM: UMZIMKULU TO DESTINATION zimkulu Taxi Rank turn right join R576 proceed and pass Rietvlei location proceed and pass, No	d pass gquma	

		<b>transport</b> Department: Transport Province of KwaZulu-P	latal		GAZETTE LGKZNG44-2016- OCT REGION: ALL
12.5	From Umz pass Bulw Harrismith left to Vols Citydeep.t rissik stree street.ther drop-offs p	JRE FROM UMZIMKULU timkhulu Riverside Taxi R er proceed turn left join N Warden,Villiers plaza pro sorus Taxi rank.there are here are drop-offs proceed to proceed turn right join I e are drop-offs proceed a proceed turn left join rissil	3 pass mooi River pass Tu	312 turn left proceed Do gela Toll Plaza proceed roceed and pass Dehoe n3 proceed and turn left Commissioner Street p eet turn right to (West g o street proceed and joi pin Devilliers Street turn	nybrook turn right join R617 I pass Vanreneen,Mentrose ek Toll Plaza Heidenurg turn : join M2 turn left to proceed and turn right join ate) Selby,martin in Bree street.There are
12.6	From Umz proceed p	JRE FROM:UMZIMKULU timkulu Taxi Rank turn rig ass Rietvlei Location proc beced and join Hope Stre	TO DESTINATION:KOKS ht join R576 proceed and p ceed and pass,Ngqumarher et proceed turn right join Do	bass Clydsdale J.S.s. pro ni juctionproceed and tu	
12.7	From Umz are drop-o pick-offs & are drop-o cross Ibisi Kokshill St dropoffs&p pass Kwar	RE FROM UMZIMKULU timkhulu Taxi Rank turn r ffs & pick-ups pass Stral pick ups)process to Kwa ffs&pick-ups proceed and Location to Esimpintshw top(drop-off&pickups))pro pick-ups) process &pass	Zulu and Slovas (drop-offs& d cross Matugulu Bridge,to eni &Esihlahleni (drop-offs ceed to KwaNkosi Stop (dr Grave Yard to Pholapaki& I .S.S. proceed and cross Do	bass Clydesdale pass M ck-ups) proceed to eluth Apick-ups) process to Du Mlozana J>S.S.(drop-of & pick-ups) proceed & C op-off &pickups) proceed Mahobe Branch(drop-off	umeni there are drop-offs & uze Duze & S.Damoyi there ifs &pick-ups) proceed and Cross Elucingweni Bridge to ed to KwaNkosi Stop fs&pick-ups))process and
12.8	From Umz Road,Thoi join N3 pa join R34 p	RE FROM:UMZIMKULU timkulu Taxi Rank left joir rnville proceed and join A ss Howick,Mooi River pro as Vrede Standerton and	TO DESTINATION:STANI R56 pass lxopo proceed a lexander Road turn left joir ceed and pass Smith,Ward join R546 proceed and pas alentle Taxi Rank(Blue Tax	and pass Richmond proc n Chief Albert Street pro den proceed turn left joir ss Charlicilies proceed a	ceed and join Howick Road n R103 proceed turn right and turn left join Nximeni
12.9	From Umz River, Har cross N12 turn right a Onyx Stree	JRE FROM:UMZIMKHHL timkhulu Taxi Rank turn lo rismith,Warden,Tall Plaza proceed turn right to Bek and join N12 proceed and et to Carletonville Taxi Ra	LU DESTINATION:CARLE eft and join R56 pass Ixopo a proceed and turn left join kesdal Taxi RankZ(drop of pass Libanon Mine procee ank and back on the same i	, Richmond,Pietermaritz R54 proceed and turn ri fs)and return to R28and d and turn right join Aqr	ght join R28 proceed and return left left proceed and
12.10	From Umz and pass I proceed at pass Reed Umzimkhu	IRE : UMZIMKHULU TO timkhulu Taxi Rank turn ri bisi proceed and pass Ri nd turn Rioght join P750 dsdale Location proceed a ulu Sekalani Taxi Rank (o	ght join P416(R56) procee etvlei proceed and pass Ma	aglela(Maber) proceed a es proceed and pass Kw m proceed and pass No he same route	and pass Ingeli Forest Motel wafile Location proceed and



## transport

Department: Transport **Province of KwaZulu-Natal** 



LGKZNG44-2016-OCT

**REGION: ALL** 

## 12.11 ROUTE 18

DEPARTURE FROM UMZIMKULU TO DESTINATION :HARDING

From Umzimkulu Taxi Rank turn right join R56 proceed and pass Clydesdale proceed and pass Ibisi Township proceed and pass Rietvlei Secondary senior Secondary School proceed and turn right to Rietvlei Taxi rank and Hospital there are drop-off and pick-ups return back and turn right join R56 proceed ABND turn left at Magalela join N2 drop -off and pick-ups proceed and turn right join marchison Street and cross Masgrave Street proceed and turn left join Field Street to Harding Taxi rank and return on the same route.

			transport Department: Transport Province of KwaZulu-Natal		GAZETTE LGKZNG44-2016- OCT REGION: ALL
1)	Ар	plication N	lumber: APP0082257	2)	Gazette Number: LGKZNG44-2016-OCT
3)	ID	NO. 79083 sociation:	S NGCOBO 00373088 MANDINI-SUNDUMBILI AND TUGELA TAXI	4)	Applicant Address: PO BOX 4832 SUNDUMBILI 4491
5)		isting Lice NO. 54111	nce Holder: BS NGCOBO 55251089	6)	Existing Licence Holder Address: 4493 SUNDUMBILI MANDINI KWAZULU-NATAL KWA-ZULU NATAL 4491
7)		<b>pe of appli</b> PERATING	cation: DECEASED TRANSFER AND NEW LICENCE	8)	Operating Licence Number: LKNKZN0127311
9)	Ve	hicle Type	: MINIBUS	10)	1 X 14 (SEATED) + 0 (STANDING)
11)	Re	gion: ILEM	IBE		
12.1		EXISTING	AUTHORITY IN THE CURRENT ROUTE NE	TWOF	RK
		ROUTE: 3			
		From Man becoming Reverse R From Meln		and th nd left	
12.2	:	ROUTE: 4			
		From Man	nges into King Dinizulu Highway in Ulundi turn		oute 2 above then along R66/ R34 becoming R66 nto Princess Magogo Street then left into Ulundi
			oute. di Taxi Rank turn right into Princess Magogo s ecoming R66 then drive backwards along the		

	transport Department: Transport Province of KwaZulu-Natal		GAZETTE LGKZNG44-2016- OCT REGION: ALL
ROUTE: 2			
From Man also chang proceed al	dini Taxi Rank turn left into Roa jes into Road No.P265, procee ong R66, turn left into Road No	ad No.P459 becoming White Stre d along and turn left and join R10 p.P323 becoming John Ross High	02.Turn left and
From Man	dini Taxi Rank turn right into R		
Drive along and procee Buthelezi	g Road No.258 and turn left int ed along R66 then left turn into Drive and left into Osborne Roa	Kangela Road and left turn in to	Mangosuthu
From Esho then drive right into M	owe Taxi Rank turn left into Ma backwards using the same for langosuthu Buthelezi Drive and	vard route or from John Ross Hig	ghway proceed into Osborne Road, then
EXISTING	AUTHORITY IN THE CURRE	NT ROUTE NETWORK	
University From Man along Gree	Park to Rekens/ Isithebe, Sund dini Taxi Rank drive along as d en Street then drive along all th	etailed in route 2 above then at Is	sithebe turn left into Blue Street then go
From agre	ed upon pick-up points in Isithe	be Industrial Area drive along all	I main streets back to the starting point
EXISTING	AUTHORITY IN THE CURRE	NT ROUTE NETWORK	
ROUTE: 6			
From Man and procee No.P237/ I	dini Taxi Rank use the outwarc ed along N2 Free Way. Drive a R618 proceed along then turn l	routes mentioned in route 2 abo long N2 and after passing KwaM eft into Riverview Road and then	sane Township turn right into Road
From Mtub	atuba Taxi Rank drive along Ir		ft into Inyathi Road
	Mandini Ta From Mana also chang proceed al Osborne R Alternative From Mana straight an Alternative Drive along and procee Buthelezi I Taxi Rank. Reverse R From Esho then drive right into M the same f EXISTING ROUTE 10 University From Mana along Gree Red Street Reverse R From agre- using the s EXISTING ROUTE 16 Mandini Ta From Mana and procee No.P237/ F Inkosi Mtu	Department: Transport Province of KwaZulu-Natal ROUTE: 2 Mandini Taxi Rank to Eshowe Taxi Rank: From Mandini Taxi Rank turn left into Road also changes into Road No.P265, procee proceed along R66, turn left into Road No. Osborne Road and into a road which lead Alternative Route: From Mandini Taxi Rank turn right into Ro straight and turn left into R102 then drive Alternatively: Drive along Road No.258 and turn left into Buthelezi Drive and left into Osborne Road Taxi Rank. Reverse Route: From Eshowe Taxi Rank turn left into Mai then drive backwards using the same forv right into Mangosuthu Buthelezi Drive and the same forward route. EXISTING AUTHORITY IN THE CURRED ROUTE 10 University Park to Rekens/ Isithebe, Sund From Mandini Taxi Rank drive along as d along Green Street then drive along all th Red Street. Reverse Route. From agreed upon pick-up points in Isithe using the same forward route. EXISTING AUTHORITY IN THE CURRED ROUTE 16 Mandini Taxi Rank to Mtubatuba Taxi Rank From Mandini Taxi Rank use the outward and proceed along N2 Free Way. Drive a No.P237/ R618 proceed along then turn I Inkosi Mtubatuba Road then proceed stra Reverse Route. From Mutubatuba Taxi Rank drive along In	Performance of KwaZulu-Natal ROUTE: 2 Mandini Taxi Rank to Eshowe Taxi Rank: From Mandini Taxi Rank turn left into Road No.P459 becoming White Streadso changes into Road No.P265, proceed along and turn left and join R1- proceed along R66, turn left into Road No.P323 becoming John Ross Hig Osborne Road and into a road which leads to Eshowe Taxi Rank. Alternative Route: From Mandini Taxi Rank turn right into Road No.459 turn left into Road No Straight and turn left into R102 then drive along as stated above to the find Alternative Route: Drive along Road No.258 and turn left into N2 Free Way then left into R66 and proceed along R66 then left turn into Kangela Road and left turn in to Buthelezi Drive and left into Osborne Road then right into a road which lead Taxi Rank. Reverse Route: From Eshowe Taxi Rank turn left into Main Road then right into John Ross then drive backwards using the same forward route or from John Ross Hig inght into Mangosuthu Buthelezi Drive and right into Kangela Road then right the same forward route. EXISTING AUTHORITY IN THE CURRENT ROUTE NETWORK ROUTE 10 University Park to Rekens/ Isithebe, Sundumbili to Isithebe Industrial Aread From Mandini Taxi Rank drive along as detailed in route 2 above then at I along Green Street then drive along all the main streets such as Yellow SI Red Street. From agreed upon pick-up points in Isithebe Industrial Area drive along al using the same forward route. EXISTING AUTHORITY IN THE CURRENT ROUTE NETWORK ROUTE 16 Mandini Taxi Rank to Mtubatuba Taxi Rank. From Mandini Taxi Rank to Mtubatuba Taxi Rank.

	transport         Department:         Transport         Province of KwaZulu-Natal	GAZETTE LGKZNG44-2016- OCT REGION: ALL
12.6	ROUTE: 5	
	Mandini Taxi Rank to Nongoma Taxi Rank. From Mandini Taxi Rank use the outwards routes as stated in route 2 above then ald becoming King Dinizulu Highway in Ulundi which changes back to R66 after passing then in Nongoma still along the same route turn left into Nongoma Taxi Rank. Reverse Route. From Nongoma Taxi Rank turn right into R66 then proceed straight to the starting por route.	Ulundi,
12.7	ROUTE: 7	
	Mandini Taxi Rank to Empangeni Taxi Rank. From Mandini Taxi Rank either drive along Road No.P459 then join Road No.258 to drive along Road No.P459 becoming White Street at Isithebe and proceed along as towards R102,at Empangeni R102 becomes Grantham Highway then turn right towa then left and drive along Tanner Road then right into a drive-way which leads to Emp finally left into a Long Distance Taxi Rank.	detailed above in route 2 ards Fourth Avenue Circle
	Reverse Route. From Empangeni Taxi Rank join Tanner Road then turn left and drive into Fourth Av along R102, use the same forward route to drive back to the starting point.	enue Circle and proceed
12.8	Route 14 From Mandini Taxi Rank to Empangeni Taxi Rank, turn right from Mandini robot, turn using Tanner Road to Empangeni Taxi Rank drop off and pick up at the rank, back to route	
12.9	ROUTE: 9	
	EXISTING AUTHORITY IN THE CURRENT ROUTE NETWORK	
	Mandini Taxi Rank to Stanger Taxi Rank. From Mandini Taxi Rank make use of outward routes as detailed in route 1 above th and Blythedale Beach in Stanger turn right into Link Street and right again joining B Stanger Taxi Rank.	
	Reverse Route. From Stanger Taxi Rank drive backwards using the same forward route.	
12.10	ROUTE: 8	
	EXISTING AUTHORITY IN THE CURRENT ROUTE NETWORK	
	Mandini Taxi Rank to Mkuze Taxi Rank. From Mandini Taxi Rank make use of outwards routes as detailed in routes 8 & 9 ab proceed along as stated in route 14 above and arrive at Mkuze Taxi Rank.	ove, then along R102



		<b>transport</b> Department: Transport Province of KwaZulu-Natal		L	GAZETTE LGKZNG44-2016- DCT REGION: ALL
1)	Application	Number: APP0082280	2)	Gazette Number: LGK	ZNG44-2016-OCT
3)	ID NO. 4909	SA SHABANGU 145180087 : SIZWE TAXI ASSOCIATION	4)	Applicant Address: P O BOX 1677 NEWCASTLE KWAZULU-NATAL 2940	
5)		ence Holder: NOT APPLICABLE APPLICABLE	6)	Existing Licence Hold NOT APPLICABLE	er Address:
7)	Type of app	lication: NEW OPERATING LICENCE	8)	Operating Licence Nu	mber: 1254571
9)	Vehicle Typ	e: MINIBUS	10)	1 X 14 (SEATED) + 0 (\$	STANDING)
11)	Region: AM	AJUBA			
12.1		FROM OSIZWENI TO MADADENIFrom Osizy to join P483 at Empompini Teku,Khuzani then			g authorised public road
12.2	Empompi authorise	ROUTE 2 OSIZWENI TO MADADENIAll section at Osizweni Township to join P483 at Jackalspan passing Empompini Teku,Khuzani then turn right to join BR2 into Madadeni passing Breuery then use any other authorised public transport route via Madadeni Shopping Center,Amajuba Regional Office use all ranking and shopping facilities.			
12.3	towards E Street,tur ROUTER Emafour, Voortrekk RESTRIC Esitolo,Es Street,rig rank.RET pass Khu Street,leff FORWAF right into into Murc ROUTE.F	B OSIZWENI TO NEWCASTLE AND RETURN/ Empompini and join Main Road P483 join N11 t n into Voortrekker Street into Newcastle Taxi R LESTRICTION: NO RESTRICTION TO AND FF Jakkalspan and join P483 turn N11,turn right in ter Street into Newcastle Taxi Rank.RETURN: S CTION TO AND FROM.C. From Osizweni Secti simbomvini,Xolani towards Empompini and join ht into Allen Street,left into Sutherland,turnright TURN:SAME AS FORWARD ROUTERESTRIC zani,Manzana,and join P483,turn right into Asip t into Murchison Street,turn right into Voortrekke RD ROUTE,RESTRICTION:NO RESTRICTION Asiphephe Road,into Albert Wessels Street,tur hison Street,turn right into Voortrekker Street ir RESTRICTION:NO RESTRICTION TO AND FF	urn rig ank.Rl ROM.B to Alle SAME on C,E P483, into V TION TION TO Al n right n right ROM.	ht into Allen Street turn le ETURN: SAME AS FORV . Freom Osizweni Sectior n Street left into Kirkland AS FORWARD ROUTE. 0 & F Emathangini,Emarc turn right into Hardwick S oortrekker Street into Ner TO AND FROM.D.From O Road,Albert Wessels Roa et int Newcastle taxi rank ND FROM.E.From Mndoz into Farraday Street,right wcastle taxi rank.RETURI	eff into Kirklands WARD n C,D & F Pass Makhanya Street,turn right into RESTRICTION: NO omeni,Esitolo Street,left into Harding wcastle taxi Dsizweni Section C,D &F ad,turn right into Hardwick K.RETURN:SAME AS zo via Dicks,join P483,turn t into Hardwick Street,left N:SAME AS FORWARD
12.4	Street,tur	ASTLE - ERMELOFrom Newcastle Terminus T n left into Allen Street,into P354T,into N11-4,pa d to Ermelo with Kerk Street and turn right into	ass Ch	arlestown,pass Volkrust,p	left into Kirkland bass Amersfort entr with
12.5	right to al Utrecht,tu Stilwater	ASTLE - EMPANGENIFrom Newcastle Taxi Ra len Street via Arbor park surburbs,turn left into urnright to Utrecht Road,intersection enter P41( BP Garage to Vryheid,turn right at cross Roads Ndundulu area,into P47(R34) into Empangeni pangeni.	N11 R R34),ti s to PP	oad,turn right to P486 via urn left at Blood river on F 523(R34) vai-Vryheid,pa	a Blauchbosch to P41(R33) and R34 via ss Melmoth,turn left to
12.6	Street,tur P486,via intersectio Bhekuzul magudu,t	ASTLE - PONGOLAFrom Newcastle Taxi rank n left to Kirkland Street,turn right to Allen Street Osizweni to Utrecht,turn right to Utrecht Road i on into P34-3(R33),via Stillwater BP Garage,tur u Township into P46(R69),via Louwsburg,turn urn left to N2 into Pongola Taxi Rank.	t,via Ai nterse rnright	rbor Park Surburb,turn lef ction enter P41(R34),turr at cross Road before Vry	ft to N11 turn right to h left at Blood River /heid into P523(R33) via
12.7	Street,tur R23 until to Harrow Rank.Ret	ASTLE TO JOHANNESBURGFrom Newcastle n left to allen Street,turn left to N11 to R23 until Pienaar Street in Volkrust turn left into R23,pas v,into Anderson,turn right to Rissik Street,turn ri urn jouney,depart from ark City Rank, Devilliers ioner Street,turn left into Simmond Street,into N	Piena S Gre ght to S Stree	ar Street,turn left to Allen ylingstrad,Balfour,turn rig Devilliers,turn left into Wa tt,turn left Harrison Street	Street,turn leftto N11 to ht into N3,turn into M2,off anderers,into park City ,turn right into



Department: Transport Province of KwaZulu-Natal



LGKZNG44-2016-OCT REGION: ALL

12.8	8. NEWCASTLE TO VRYHEIDSizwe Taxi Rank in Newcastle to join Voortrkker Street turn left into Marrchison Street, right into Allen Street Continue with N11, turn right P483 Road, turn right to R34 road, turn left at Bllod River to R34 Road into Vryheid join Kerk Street up to Vryheid Station Taxi Rank and return over the same route.RESTRICTION: PASSENGER TO BE PICKED AND DROPPED OF AT BLOOD RIVER ONLY.
12.9	9. NEWCASTLE TO PAULPIETERSBURGFrom Newcastle Taxi Rank join Voortrekker Street turn left into Marchison Street right into Allen Street, turn left into N11 turn right to join P483 turn right R34 turn left at Blood River to R34 towards Still Water, from Still Water turn left into Paulpietersburg Taxi Rank, return over same route.
12.10	10. NEWCASTLE TO ULUNDIFrom Newcastle Taxi Rank join Voortrekker street,turn left into Marchison Street,right into Allen Street,turn left into N11,turn right to join P483,turn right R34,turn left at Blood River to R34 towards Still Water continue towards Vryheid and turn right to join Memoth Road until into Ulundi turn off proceed until Ulundi Taxi Rank and return along the same route.
12.11	ROUTE 11OSIZWENI TO UTRECHT & RETURN(a) From Osizweni Section C,D&E via Top Rank towards Empompini join P483 Road via Kubeka stand Eshlahleni Jackalaspan,Dicks turn off Mndozo School H\Khumalo Stand,Esiteshini,Rautmans Dairy Stop,Zimbuthu Area Stop,KwaCele Stop via either White City Emadaleni to Utrecht taxi Rank.Return as same as forward routeRestriction:No restriction to and from(b) From Osizweni Section via Makhanya,Ema Four P483 Road via Enyonini Stop,Emasangweni stop Dicks bus stop,Zimbutb Area via either White City or Emadeleni until Utrecht Taxi Rank.RETURN: SAME AS FORWARD ROUTE.RESTRICTION: NO RESTRICTION TO AND FROM.(c) From Osizweni C,D &E via Top Rank,Emathangini,Emaromeni Esitolo Esibomvu Xolani towards Empompini via P483 Road to Dick turn off Mndozo bus Stop to Madeleni until Utrecht Taxi Rank.RETURN: SAME AS FORWARD ROUTE.RESTRICTION:NO RESTRICTION TO AND FROM.(d)From Osizweni Section C,D &E via khuzani,Manzana & join main road to P483 dicks turn off Mndozo bus Stop Zimbuthu Area,Kwacele Stop via White City or Emadeleni until Utrecht Taxi Rank.RETURN:SAME AS ORWARD ROUTE.RESTRICTION:NORESTRICTION TO AND FROM.
12.12	12. NEWCASTLE - PIET RETIEFFrom Newcastle Taxi Rank,into Terminus Street,turn right to Voortrkker Street,turn left to Kirkland Street,turn left to Allen Street,turn left to N11, pass Charlestorm,into Langsnek Street at Volkrust,turn right at De Kock Street into R543,pass Vukuzakhe Township into Van Rebeck Street at Wakkerstroom,turn left to Kruger Street into R543,pass Durkers Dorp (Mapola) into Kerk Street at Piet Retief,turn right to Zuidend street,turn left into Westend Street,into Piet Retief Taxi Rank.
12.13	13. NEWCASTLE - DURBANFrom Newcastle Taxi Rank Voortrekker Street turn to Kirkland Street,turn to Allen Street turn to N11,bypass ladysmith,Estcourt,Mooiriver,Pietermaritzburg drop passenger at Pinetown.
12.14	14. ROUTE TO DUNDEEFrom Newcastle Taxi Rank into Voortrekker Srteet,turn to Allen Street to N11,bypass Danhauser to Dundee Taxi Rank and return.NO PICKING UP EN ROUTE ON FORWARD JOURNEY,NO PICKING UP OR DROPPING OFF EN ROUTE ON RETURN JOURNEY.
12.15	15. TO LADYSMITHFrom Newcastle Taxi Rank into Voortrekker Street, turn Allen Street to N11, to Ladysmith Taxi Rank and return with passenger via same route.NO PICKING UP EN ROUTE ON FORWARD JOURNEY, NO PICKING UP OR DROPING OFF EN ROUTE ON RETURN JOURNEY.
12.16	16. ROUTE TO PIETERMARITZBURGFrom Newcastle Taxi into Voortrekker Street turn Kirkland Street,turn Allen Street take N11 bypass ladysmith,Estcourt to N3 bypass Mooiriver,Howick to Pitermaritzburg and return with passengers via same route.NO PICKING UP EN ROUTE ON FORWARD,JOURNEY,NO PICKING UP OR DROPPING OFF EN ROUTE ON RETURN JOURNEY.
12.17	17. Newcastle to SpringFrom Sizwe Taxi Rank Newcastle into Voortrekker street, turn left into Kirkland street left into Allen street into N11 R23 Volkrus until Pienaar street, then left into R23 again passing Greylingstad, turn right into R51 passing Balfour Nigel up to Spring into second street then to long distance taxi at model transfer centre and return on the same route.NO PICKING UP EN ROUTE ON FORWARD JOURNEY,NO PICKING UP OR DROPPING OFF EN ROUTE ON RETURN JOURNEY.
12.18	1. NEWCASTLE TO JOHANNESBURG From Newcastle Taxi rank,join Voortrekker Street,left to Kirkland Street,turn left to allen Street,turn left to N11 to R23 until Pienaar Street,turn left to Allen Street,turn leftto N11 to R23 until Pienaar Street in Volkrust turn left into R23,pass Greylingstrad,Balfour,turn right into N3,turn into M2,off to Harrow,into Anderson,turn right to RissikStreet,turn right to Devilliers,turn left into Wanderers,into park City Rank.Return jouney,depart from ark City Rank, Devilliers Street,turn left Harrison Street,turn right into CommissionerStreet,turn left into Simmond Street,into M2 East into N3 and then continue with same route.Newcastle
12.19	2. NEWCASTLE TO ULUNDI From Newcastle Taxi Rank join Voortrekker street,turn left into Marchison Street,right into Allen Street,turn left into N11,turn right to join P483,turn right R34,turn left at Blood River to R34 towards Still Water continue towards Vryheid and turn right to join Memoth Road until into Ulundi turn off proceed until Ulundi Taxi Rank and return along the same route.

	transport Department: Transport Province of KwaZulu-Natal		GAZETTE LGKZNG44-2016- OCT REGION: ALL	
1) Applica	ion Number: APP0082285	2)	Gazette Number: LGKZNG44-2016-OCT	
ID NO. 5	It: DB GEMBE 407135301085 ion: IMBALI UNIT 13 AND 15 TAXI ATION	4)	Applicant Address: 540 UNIT 15 IMBALI, PMBURG KWA ZULU NATAL 3200	
	Licence Holder: NOT APPLICABLE OT APPLICABLE	6)	Existing Licence Holder Address: NOT APPLICABLE	
7) Type of	application: NEW OPERATING LICENCE	8)	Operating Licence Number: LKNKZN0127965	
9) Vehicle	Type: MINIBUS TAXI	10)	1 X 9-16 (SEATED) + 0 (STANDING)	
11) Region:	UMGUNGUNDLOVU			
<ul> <li>1. PHASE 4</li> <li>I. PHASE 4</li> <li>INBOUND: From (Origin): Phezulu / Nozulu Road Terminus (KPE0006) To (Destination): Slatter Street Taxi Terminal (KPC0023) ROUTE: Phezulu, N30, Unnamed Road, N20, Return N30, Phezulu, Nozulu, Willowfontein, F.J. Sithole, Sutherland, Moses Mabhida (Edendale), Langalibalele (Longmarket), Retief, Pietermaritz, Slatter</li> <li>OUTBOUND</li> <li>From (Origin): Slatter Street Taxi Terminal (KPC0023) To (Destination): Phezulu / Nozulu Road Terminus (KPE0006)</li> <li>ROUTE: Pietermaritz, Pine, Moses Mabhida (Edendale), Sutherland, F.J. Sithole, Willowfontein, Nozulu, Phezu ALTERNATE ROUTINGS</li> <li>OUTBOUND:</li> <li>A.Pietermaritz, West Street Bus / Taxi Station, West, Jabu Ndlovu (Loop), Moses Mabhida (Edendale), Sutherland, F.J. Sithole, Willowfontein, Route 9, Route 6, N30, unnamed, N30, Phezulu</li> <li>B.Pietermaritz, West Street Bus / Taxi Station, West, Burger, Moses Mabhida (Edendale), Sutherland, F.J. Sithole, Willowfontein, Route 9, Route 6, N30, unnamed, N30, Phezulu</li> <li>C.Pietermaritz, West Street Bus / Taxi Station, West, Prince Alfred, Campsdrift, Moses Mabhida (Edendale), Sutherland, F.J. Sithole, Willowfontein, Route 9, Route 6, N30, unnamed, N30, Phezulu</li> </ul>				

		transport Department: Transport Province of KwaZulu-Natal		GAZETTE LGKZNG44-2016- OCT
40.0				REGION: ALL
12.2		S PHASE 2,3 & 4		
	INBOUND			
		in): Phezulu / Nozulu Road Term ation): Slatter Street Taxi Termina		
		F.J. Sithole, Sutherland, Moses	named Road, Return Unnamend Road, Mabhida (Edendale), Langalibalele (Lo	
	OUTBOUN	D:		
	From (Orig To (Destin	in): Slatter Street Taxi Termina ation): Phezulu / Nozulu Road Te		
	ROUTE:Pi	etermaritz, Pine, Moses Mabhida	Edendale), Sutherland, F.J. Sithole, W	illowfontein, Nozulu, Phezulu
	ALTERNA	TE ROUTINGS		
	OUTBOUN	D:		
		ritz, West Street Bus / Taxi Stratic , F.J. Sithole, Willowfontein, Nozu	on, West, Jabu Ndlovu (Loop), Moses N lu	/labhida (Edendale),
	B.Pieterma Willowfonte		Burger, Moses Mabhida (Edendale), S	Sutherland, F. J. Sithole,
		ritz, West Street Bus/Taxi Station , F.J. Sithole, Willowfontein, Nozu	, West, Prince Alfred, Campsdrift, Mose lu	es Mabhida (Edendale),

	transport         Department:         Transport         Province of KwaZulu-Natal	GAZETTE LGKZNG44-2016- OCT REGION: ALL
12.3	3. PHASE 1	
	INBOUND:	
	From (Origin): Ekuthuleni Road Terminus (KPE0195) To (Destination): Slatter Street Taxi Terminal (KPC0023)	
	ROUTE: Ekuthuleni, Samela, Phezulu, Nozulu, Samela, Ekuthuleni, Route9, Willowi Sutherland, Moses Mabhida (Edendale), Langalibalele (Longmarket), Retief, Pieterm	
	OUTBOUND:	
	From (Origin): Slatter Street Taxi Terminal (KPC0023) To (Destination): Ekuthuleni Road Terminus (KPE0195)	
	ROUTE: Pietermaritz, Pine, Moses Mabhida (Edendale), Sutherland, F.J. Si Ekuthuleni	thole, Willowfontein, Route 9,
	ALTERNATE ROUTINGS	
	OUTBOUND:	
	A.Pietermaritz, West Street Bus / Taxi Station, West, Jabu Ndlovu (Loop), Moses Ma Sutherland, F.J. Sithole, Willowfontein Route 9, Ekuthuleni	bhida (Edendale),
	B.Pietermaritz, West Street Bus / Taxi Station, West, Burger, Moses Mabhida (Edeno Sithole, Willowfontein, Route 9, Ekuthuleni	dale), Sutherland, F.J.
	C.Pietermaritz, West Street Bus / Taxi Station, West, Prince Alfred, Campsdrift, Mose Sutherland, F.J. Sithole, Willowfontein, Route 9, Ekuthuleni	es Mabhida (Edendale),

X		transport Department: Transport Province of KwaZulu-Natal	GAZETTE LGKZNG44-2016- OCT REGION: ALL
12.4	4. UNIT 15		
	INBOUND:		
	From (Orig To (Destina		
		Ekuthuleni, Ngcwe, Hlomuka, Ngcwe, Ekuthuleni, Route 9, Q7,Q5, Cedar, Q7, Route 9, Willofontein, F.J. Sithole, Sutherland, Moses Mabhid et), Retief, Pietermaritz, Slatter	
	OUTBOUN	ID:	
	From (Orig To (Destina	in): Slatter Street Taxi Terminal (KPC0023) ation): Ekuthuleni Road Terminus (KPE0195)	
	ROUTE: Ekuthuleni.	Pietermaritz, Pine, Moses Mabhida (Edendale), Sutherland, F.J. Sith	ole, Willowfontein, Route9,
	ALTERNA	TE ROUTINGS	
	OUTBOUN	ID:	
		aritz, West Street Bus / Taxi Station, West, Jabu Ndlovu (Loop), Moses Ma , F.J. Sithole, Willowfontein, Route 9, Ekuthuleni	bhida (Edendale),
	Willowfonte C. Pieterma	aritz, West Street Bus/Taxi Station, West, Burger, Moses Mabhida (Edenda ein, Route 9, Ekuthuleni aritz, West Street Bus/Taxi Station, West, Prince Alfred, Campsdrift, Moses , F.J. Sithole, Willowfontein, Route9, Ekuthuleni	

X	transport         Department:         Transport         Province of KwaZulu-Natal	GAZETTE LGKZNG44-2016- OCT REGION: ALL
12.5	5. SHAYAMOYA	
	INBOUND:	
	From (Origin): Phezulu / Nozulu Road Terminus (KPE0006) To (Destination): Slatter Street Taxi Terminal (KPC0023)	
	ROUTE: Phezulu, N30, Siwela, N33, N31 Phezulu, Nozulu, Willowfontein, Edendale, Longmarket, Retief, Pietermaritz, Slatter	, F.J. Sithole, Sutherland,
	OUTBOUND:	
	From (Origini): Slatter Street Taxi Terminal (KPC0023) To (Destination): Phezulu / Nozulu Road Terminus (KPE0006)	
	ROUTE : Pietermaritz, Pine, Moses Mabhida (Edendale), Sutherland, F.J. Si Willowfontein, Nozulu	ithole,
	ALTERNATE ROUTINGS	
	OUTBOUND:	
	A. Pietermaritz, West Street Bus / Taxi Station, West, Jabu Ndlovu (Loop), Moses N Sutherland, F.J. Sithole, Willofontein, Nozulu	Mabhida (Edendale),
	B. Pietermaritz, West Street Bus / Taxi Station, West, Prince Alfred, Camsdrift, Moe Sutherland, F.J. Sithole, Willowfontein, Nozulu	eses Mabhida (Edendale),
	C. Pietermaritz, West Street Bus / Taxi Station, West, Prince Alfred, Campsdrift, Mo Sutherland, F.J. Sithole, Willofontein, Nozulu	oses Mabhida (Edendale),

		<b>transport</b> Department: Transport Province of KwaZulu-Natal		GAZETTE LGKZNG44-2016- OCT REGION: ALL
1)	Application	Number: APP0082286	2)	Gazette Number: LGKZNG44-2016-OCT
3)	ID NO. 6008	KS DUBAZANE 190374089 : SIYANDA TAXI ASSOCIATION	4)	Applicant Address: C1823 UMSUNDUZI RD KWAMASHU 4360
5)	Existing Lic ID NO. 6209	ence Holder: MS DUBAZANE 085488089	6)	Existing Licence Holder Address: C 1823 UMSUNDUZI ROAD KWAMASHU KWA-ZULU NATAL 4359
7)	Type of app	lication: DECEASED TRANSFER	8)	Operating Licence Number: LGKZN1403000855
9)	Vehicle Typ	e: MINIBUS	10)	1 X 15 (SEATED) + 0 (STANDING)
11)	Region: GR	EATER NORTH		
12.1	SIYANDA ROUTE A. FORW 1.Siyanda Inanda R Soldiers Avenue I 2.Siyanda Road Into Warwick 3.Siyanda And Left Russel S 4. Siyanda Into Alice Lane. B.RETUF 1. From T Sea Cow West Tax 2. From T Street Int Highway, 3. From T	ARD JOURNEY: SIYANDA TO DURBAN a East And West Into Malandela Road, Int oad, Springfield Park Into Seacow Lake R Way, Right Turn Into Queen Street, Right nto Siyanda Rank At Etna Lane . a Into Malandela Road, To Newlands East o Umgeni Road, Into Soldiers Way, Right I Avenue To Siyanda Rank At Corner Of OI a To Malandela Road Into Newlands East Turn Into Umngeni Road (M19) Becoming treet, Into Leopold Street To Warwick Ave la East And West To Malandela Road, To Street, Into Soldiers Way, Into Leopold S RN ROUTE: DURBAN TO SIYANDA Rank Into Warwick Avenue, Right Into Alic Lake Road, Into Inanda Highway (M21), it Rank. Faxi Rank Into Warwick Avenue, Right Into o Canongate Road, Into N3, Into N2, Into Into Inanda Road To Malandela Road To Faxi Rank Into Warwick Avenue Into Alice	to Inanda Ro Road, Right I Into Russel t Drive, Into Into Queen S Id Dutch And Drive To Qu g Umngeni R nue And En Inanda Roa treet Into Wa ce Street, Lei To Inanda Ro o Alice Stree M19/M21, Co o Siyanda Ea e Street Into vad, Left Into	ueen Nandi Drive, Turn To N2, Left To On Ramp toad (R102) Into Soldiers Way, Queen Street, d At Siyanda Rank At Etna Lane. d To M19, Into N2 To N3, Into Old Dutch Road, arwick Avenue And End At Siyanda Rank At Etna ft Into Albert Street, Into Umngeni Road, Left Into toad, Into Malandela Road To Siyanda East & et, Right Into Market Road, Right Into Leopold Off Ramp Left Into Inanda Highway, Into Inanda ast & West Taxi Rank. Old Fort Road, Into Nmr Avenue, Into Goble Road, Queen Nandi Drive, Into Newlands East Drive,



		<b>transport</b> Department: Transport <b>Province of KwaZulu-Natal</b>			GAZETTE LGKZNG44-2016- OCT REGION: ALL
1)	Application	Number: APP0082301	2)	Gazette Number: LG	KZNG44-2016-OCT
3)	Applicant: E ID NO. 8801 Association		4)	Applicant Address: P. O. BOX 7155 ESIKHAWINI 3887	
5)	Existing Lic ID NO. 5410	ence Holder: N DLAMINI 075602082	6)	Existing Licence Hol P O BOX 2084 EMPANGENI	lder Address:
				3880	
7)	Type of app	lication: NORMAL TRANSFER	8)	Operating Licence N LGKZN0703000638	umber:
9)	Vehicle Typ	e: MINIBUS	10)	1 X 15 (SEATED) + 0	(STANDING)
11)	Region: UT	HUNGULU			
12.1	Depart Es carry stra	VINI TO RICHARDSBAY sikhawini Taxi Rank, turn left into Mthomboni R ight down the B10 (P106), past Madlankala, tur rterial carry straight into Bullion Boulevard, ther	rn righ	into R34 (John Ross P	Parkway), turn left West
12.2	ESIKHAV Depart Es straight d Allee, 100 Allee, off	2. " VINI TO RICHARDSBAY via Alton sikhawini Rank, left into Mthomboni Road, right own the B10 (P106), past Madlankala, turn righ 0 metres away from the road, off loading at bus loading at Amalgamated, Engine Garage, Ikhw left into Bullion Boulevard and turn left into Tax	nt into l stop ( ezi de	R34 (John Ross Parkwa Maringini), return back s port Bell, Shell Garage,	ay), turn right into Alumina straight across Alumina ZCBF, Dollar Drive, turn
12.3	ESIKHAV Depart Es turn left ir Motors an into R34, to Empar	3. " VINI TO EMPANGENI RAIL sikhawini Rank, turn left into Mthomboni Road, nto R34 (John Ross Parkway), straight into Tan nd turn left into B Rank, off loading then turn int turn right into Maxwell Street, then left into Lot ngni Circle, left into Tanner Road, then right into Maxwell Street, left into Lot 63, taxi rank Empa	ner Ro o Mair 63 Ta: o B-Ra	ad, off loading at Kentu Road, turn left and righ ki Rank, turn right into N nk, turn right into Tanne	ucky, Post Office, Emric ht Grantham Highway, back I2 (Ngoya x Roads) straight er Road, turn left into R34,
12.4	ESIKHAV Depart Es Ross Par at Centra	I. VINI TO EMPANGENI LOT 63 sikhawini Rank, turn left into Mthomboni Road, kway), straight into Main Road, off loading at S I Park, Total Garage, turn right into Maxwell Str ng the same route	peedy	turn left into President	Swart Avenue, off loading
12.5	ESIKHAV Depart Es D887 to N turn right	5. VINI (MPEMBENI) TO RICHARDSBAY sikhawini Taxi Rank, turn right into Mthomboni I Mpembeni (Lexon tea room), turn back along D into R34 (John Ross Parkway), turn left into W nto Taxi City Rank Richardsbay, along the sam	887, si est Ce	raight down the B10(F ntral Arterial, carry strai	2106), past Madlankala,

X	transport Department: Transport Province of KwaZulu-Natal	GAZETTE LGKZNG44-2016- OCT REGION: ALL
12.6	"ROUTE 6. " ESIKHAWINI (PORT DUNFORD) TO EMPANGENI Depart Esikhawini Rank to Port Dunford, along D537 to kwaMoli tea room and turn D1597, straight to Masongo X Roads, turn left into Mdlebe Mpuma, right into Meloni the B10 (P106), past Madlankal, turn left into R34 (John Ross Parkway), turn left int Kentucky, Post Office, Emric Motors, left into B-Rank, back into Main Road, left and turn right into Maxwell Street, then left into Lot 63 Taxi Rank Empangni, and return a	i (P106), carry straight down o Tanner Road, offloading at right into Grantam Highway,
12.7	ROUTE 7. ESIKHAWINI TO DURBAN Depart Esikhawini Rank, carry straight into D1567, turn left into N2 Freeway, carry of Argyle Road, turn left into Umgeni Road, turn right into Leopold Street, off loading a straight to Market Street, off loading at Berea New Market Durban, return along the	t Durban Station, carry
12.8	ROUTE 0 CHARTER SERVICE FROM ESIKHAWINI TAXI RANK TO POINT WITHIN THE PROVINCE OF KZN ON SETTING DOWN OF PASSENGERS EN ROUTE.	ILY.NO PICKING UP OR

		<b>transport</b> Department: Transport <b>Province of KwaZulu-Natal</b>		GAZETTE LGKZNG44-2016- OCT REGION: ALL
1)	Application	Number: APP0082302	2)	Gazette Number: LGKZNG44-2016-OCT
3)	Applicant: LA	A NKOSI	2) 4)	Applicant Address: P.O BOX14319 MADADENI 2951
5)	Existing Lice ID NO. 38011	ence Holder: S NKOSI 185224084	6)	Existing Licence Holder Address: P O BOX 10211 MADADENI KWA-ZULU NATAL 2951
7)	Type of appl	ication: DECEASED TRANSFER	8)	Operating Licence Number: LKNKZN0128227
9)	Vehicle Type	: NOT AVAILABLE	10)	1 X 11 (SEATED) + 0 (STANDING)
11)	Region: AMA			
12.1	2.1 ROUTE 1 From KwaHofina Canan Section new settlement housing and the riverside proceed straight on road between Section 3 and Riverside Housing at four way stop proceed straight via Methodist Church via Section Clinic and Taxi Rank,turn right at Section 1 Rank proceed straight turn left at KwaMavuso Corner house proceed straight turnleft at Lutheran Church proceed straight turn right at Embongolweni Church,via BP Garage via Amajuba District Office Ikhwezi Section and via SAPS Station Madadeni at robot turn right to Ingagane intersection,turn right at the robot crossing Ingagane River via Matukusa New Township at Keyway Motors (Mastukusa) robot proceed straight via Railway Station Karbochem,turn left enter Road N11 and turn right into Allen Street to Newcastle,via Arbor Park Town Houses,proceed on Allen Street enter Newcasle,turn left at Kirkland Street,turn right at Voortrekker Street proceed straight across Terminus Street Taxi Rank return with same route to Madadeni Township. OR Turn right at Keyway Motors robot into Albert Wesswls Road via Emabhodini(Newcasle Textile Industries and heavy engineering industry),proceed straight Engen Garage via Four way stop proceed straight,turn right at ro via Kardbro Testing Station,turn right enter Hardwick Street,turn left at Kings Hotel into Harding Street proceed straight across Terminus Street enter Newcasle approved Taxi Rank return with same route to Madadeni Township.			
12.2				
	MADADE	NI TO NEWCASTLE		
	Section 3 Taxi Rank turn left at District Of right at the (Matukusa Allen Stre Kirkland S the same OR	and Riverside Housing at four way stop proceed t, turn right at Section 1 rank proceed straight, t Lutheran Church proceed straight, turn right E fice Ikhwezi Section and via SAPS Station Mac e robot crossing Ingagane River via Railway St a) robot proceed straight via Railway Station Ka et to Newcastle, via Arbor Park Town Houses, Street, turn right at Voortrekker Street proceed s route to Madadeni Township.	ed stra turn le mbon dadeni ation N arboch proce straigh	at Robot, turn right to Ingagane intersection, turn Matukusa New Township at Keyway Motors Iem, turn left enter Road N11 and turn right into
	heavy eng robot via P proceed s Kirkland S	gineering industry. Proceed straight via Engine Kardbro Testing Station, turn right enter Hardwi	Garag ick Str Furnis d straig	e. Via Four way stop proceed straight, turn right at eet, turn left at Kings Hotel into Harding Street hers, into Allen Street proceed straight, turn left at ght across Terminus Street enter Newcastle



Department: Transport **Province of KwaZulu-Natal** 



**REGION: ALL** 

# 12.3 ROUTE 2

From Madadeni Library and Community Hall, turn left via Beer Wholesale, turn right at robot, and proceed via Amajuba College via Magistrate Office. OR

From Madadeni Library, turn right to Road intersection between Section 2 and 3, turn left via KwaSbali Tavern (between 2 and 3), turn left Methodist Church, proceed via Section 1 Clinic via Khuzani Shopping Centre, proceed straight via BP garage, via Amajuba District Municipality Office, via Ikhwezi Section/Police Station, Turn right at Robot, turn right to Ingagane Road intersection. Turn right at the robot crossing Ingagane River; via Matukusa New Township at Keyway Motors (Matukusa) robot proceed straight via Railway Station Karbochem. Turn left enter Road N11 and right into Allen Street to Newcastle via Arbor Park Town houses, proceed on Allen Street enter Newcastle. Turn left at Kirkland Street, turn right at Voortrekker Street proceed across Terminus Street enter approved Newcastle Taxi Rank. Return with the same route to Madadeni Township.

#### 12.4 ROUTE 3

From Madadeni High School turn right at eMatsheni Amhlophe via eNyokeni Section 3, turn left Vodacom Containers via Bhekukuphiwa Restaurant, left at eHashini Stop via St John Church, turn right towards Shoprite Centre, right at Clinic No.7, via KwaSbali Tavern, turn left at Methodist Church, via Clinic No.1 at Section 1 via Section1, turn left at BP Garage, via Amajuba Municipality Office, via Ikhwezi Section, via Madadeni Police Station, turn right at robot, right at Ingagane intersection Robot, enter Road 0483 from Utrecht, Osizweni to Newcastle, turn right at Keyway Motors to Emabhodi, via Protection Service turn enter right Allen Street at keyway Motors proceed straight, via Railway Station via Karbochem off-ramp turn left enter N11, turn right at Allen Street to Newcastle, proceed on Allen Street, turn left at Kirkland Street, turn right at Voortrekker Street, proceed across Terminus Street enter approved Newcastle Taxi Rank. Return with same route to Madadeni Township. OR

#### ALTERNATE: ROUTE 3

Starting point same as above but at Keyway Motors proceed straight, via Railway Station, via Karbochem offramp, turn left enter N11, Turn right at Allen Street to Newcastle, proceed straight via Arbor Park Suburbs proceed along Terminus Street enter Newcastle approved Taxi Rank. Return same route to Madadeni Township.

#### 12.5 ROUTE 4

From KwaBester (turn off to Iscor), via Hostel, via Egesini, right at road intersection, right at Zenzele T-junction (between 4 and 5), via Wall to Wall shop, via Surgery, via Ezincwadini, via Mazibuye Testing Station, left of right via Amajuba College, via Magistrates Office, via Police Station, turn right at Ingagane Intersection and robot. At Keyway Moors proceed straight via Railway Station, via Karbochem, turn left or enter N11 Road, turn right at Allen Street, via Arbor Park, Police Station/Newcastle High School, turn left at Kirkland Street, turn right at Voortrekker Street proceed across Terminus Street enter approved Newcastle Taxi Rank. Return with same route to Madadeni Township.

From bester Stop T-disjunction (Iscor PTY LTD), turn off. Turn left at eMatsheni Amhlophe proceed straight via Old KZT Depot, via World of Praise Church, turn right at T-junction, turn left at Robot Beer Wholesale, Enter road between Section 2 East and Section 5 West, turn right proceed on road, via Section 5, Amajuba College, Magistrates Office and Police Station proceed to Ingagane T-Junction, turn right to Ingagane intersection. At Kewway Motors (Matukusa) robot proceed straight via Railway Station Karbochem, turn left enter Road 11 and turn right into Allen Street to Newcastle. Via Arbor Park Town houses, proceed on Allen Street enter Newcastle, turn left at Kirkland Street, turn right at Voortrekker Street proceed across Terminus Street enter approved Newcastle Taxi Rank. Return with same route to Madadeni Township.



Department: Transport **Province of KwaZulu-Natal**  GAZETTE LGKZNG44-2016-OCT

12.6	ROUTE 5
	From Zenzele Shopping Centre, turn right at Madadeni Hospital, turn left at Thokoza Shopping Centre, turn right at School for Deaf, turn left Clinic No.5, Section5, via Ntobeko L. P. School, turn left or right Amajuba College, via Magistrate Office, via Police Station, Turn right to Ingagane intersection, turn right at the robot crossing Ingagane River, via Matukusa new Township. At keway Motors (Matukusa) robot turn right at the robot crossing Ingagane River, via Matukusa new Township. At keway Motors (Matukusa) robot turn right at intersection between 5 and 2 towards Beer Wholesale, turn left at robot, proceed. Turn left at Clinic 3 Section 3 via KwaSibali tavern, Turn left at Methodist, via Section I, via Amajuba District Office, via Khuzani Shopping Center, left at BP Garage, via Magistrate via Amajuba District, via Ikhwezi Section, turn right at Madadeni Police Station robot, proceed straight turn right into P483 road to Matukusa new settlement (pick and drop) proceed straight, turn at Keway Motors into Asiphephe Road proceed straight enter Albert Wessels drive to Newcastle Textile Industries offload and load all around Textile Industries or return with same route to Madadeni approved taxi Rank. OR
	Office, via Khuzani Shopping Center, left at BP Garage via Magistrates Office via Amajuba District via Ikhwezi Section, right at Madadeni Police Station robot, proceed to Newcastle or return with same route to approved Checkers Taxi Rank.
12.7	ROUTE 6
	From Brewery (Sorgum Beer) Town Miles Tavern (KwaMsimango), turn left at Brewery, via Ithala Industrial site at Section 6, turn right across road Moyomuhle Taxi Rank, Turn right at KwaDlamini Corner House between Hospital and Section 6, proceed straight, turn left Zenzele Shopping Center at Section 5, proceed between Section5 and Madadeni Hospital. Turn right at road intersection Short Homes. Via Cripple Centre via Education (Office Circuit Office) road between Section 5 opening veld, via Amajuba Technology Centre, left enter road from old KZT depot, Beer Wholesaler, via Amajuba College, via Magistrate Office proceed straight via Railway Station, Karbochem, turn left enter road N11 and return right into Allen Street to Newcastle, via Arbor Park Town Houses, proceed on Allen Street enter Newcastle, turn left at Kirkland Street, turn right at Voortrekker Street, proceed across Terminus enter approved Newcastle Taxi Rank. Return with same route to Madadeni Township.
12.8	ROUTE 7
	From N Section Taxi Rank KwaNyembe, turn right enter P Section enter road from P1 Stop, via Post Box, turn left at Stafford Clinic or right. Turn right enter M Section. Turn right at road intersection via Dedangifunde High School, turn left Muzikayise Junior Primary, turn right enter L Section straight turn left on road between Section 7 and Section 6 to Madadeni Brewery via Virginia Supermarket, via Madadeni Light Industries, via Binda Hardware Moyomuhle Taxi Rank and Community Centre. At robot turn right enter Main Road P483 from Newcastle to Osizweni, Buffalo flats and Utrecht to Newcastle at Ingagane robot cross-over Ingagane River turn left at Keyway Motors robot into Asiphephe Road enter Albert Wessels Road. Via light and textile Industries eMabhodini to Newcastle via Protection Service turn right Allen Street proceed turn left at Kirkland Street, turn right at Voortrekker Street proceed across Terminus Street, enter approved Newcastle Taxi Rank. Return with same route to Madadaeni Township.

	transport         Department:         Transport         Province of KwaZulu-Natal	GAZETTE LGKZNG44-2016- OCT REGION: ALL
12.9	Shop, straight, via Zenzele Shopping Complex, via Mada and via Circuit Office, via Amajuba Technology Centre, t Magistrates Offices and Madadeni Police Service, turn le new settlement, at Amatukusa robot, turn right into Asiph via Emabhodini Textile and Light Industies. ALTERNATIVE ROUTE From Egesini Section 7 R via Khulakahle Creche, via Mo	eft at Ingagane intersection robot Road 483, via Matukusa hephe Road, proceed straight enter Albert Wessels Road, bebowolwazi Primary School, turn right at Mcebowolwazi House L597, turn right at Mazulu High School, turn left at at road intersection, via Cripple Centre, via Education ection 2 road, via Amajuba College, via Magistrates station, turn right at Asiphephe Road, eneter Albert tection Services, turn right, enetr Allen Street, proceed ker Street, proceed across Terminal Street, enter
12.10	turn left at Mkhulukhulu Store, turn right at Kusakusa/So Ekuphakameni Store, turn left at Lokothwayo Brick Block Madoda Butchery and Café Enterprise, turn right at Mad Light Textile Industries, via Binda Building Material Supp Centre. At robot turn right enter main road from Newcasi robot to the next robot via Keyway Motors, return right to Karbochem off-ramp, turn left enter N11 about 1 kilomet	ight, enter P 1 Section (MTN Arial) Buhlebomshado Shop, mething XM Section, via Eyakho Complex go straight via ks, turn right at Ekhamduze Liquor Store L Section, via adeni Brewery via Virginia Supermarket, via Madadeni ily Store, straight Moyomuhle Taxi Rank via Community tle to Osizweni Utrecht- straight across Ingagane River
12.11	Isikhalisezwe S. Primary School, proceed across Theku Madadeni, turn right at Iscor Hostel, via Iscor Hostel (Ing Amhlophe, turn right at corner house KwaMdlalose proce approved Taxi Rank off-load and return with same route ALTERNAIVE ROUTE From KwaMdlalose corner house proceed straight via Cl at road intersection proceed straight via KwaSibali turn la Taxi Rank via Ekhuzani, via Embongolweni, via BP Gara	Iqayi Hostel) proceed straight turn left at eMatsheni eed straight turn left Shoprite Checkers enter Checkers to Masondeza. heckers Shopping Center, via Section 3 Clinic, turn right eft at Methodist Church proceed straight via Section 1

2	K		<b>transport</b> Department: Transport Province of KwaZulu-Natal		GAZETTE LGKZNG44-2016- OCT REGION: ALL
12.	.12	ROUTE 1	1		
		SIBHASH	A (KILBARCHAN)		
			d turn right at Allen Street.	Terminus Street, Turn right at Voortrekke	er Street, turn left at Kirkland
		Provincial right to Inc same rout Street via	Hospital Newcastle Prison turr dian Village return same route a te turn left into Ingagane Road, Old PowerStation. Proceed str	Terminus Street, turn left at Sutherland S n right into Allen Street, proceed turn righ across N11, left into Kilbarchen Village, tu turn left to Kilbarchen Golf Club return sa aight into Ingagane Township; turn left in urn with same route to Madadeni.	nt intoN11 Ladysmith Road, turn urn left at 4th Avenue return ame route turn left, at Buthelezi
		From New Street, pro at Hospita P483 Roa Point Cerr	oceed straight turn left at Suthe Il Street proceed straight turn ri Id to Madadeni, Osizweni and L	ess Terminus Street, turn left at Voortrekk rland Street via Pick 'N Pay Shopping ce ght Allen Street via Arbor Park Suburb, tr Jtrecht, turn right Karbochem via Karbocl ezibuhle Settlement (known as Empong)	enter via Technikon SA. Turn left urn left enter N11 turn right into hem proceed straight via Roy
			TIVE TO ROUTE 11 to Ballangeigch and return and	l turn left toVezibuhle	
12.	.13	ROUTE 12	2		
		FROM MA	ADADENI TO OSIZWENI TOW	NSHIP	
		right at BP Church. S KwaMabo turn left at Proceed s 6 and Mac and section left at the p Empanger Xolani Hig Centre, pr S.A.P.S. S Homes Ho at Depot. 0 right at Kw Proceed S	Garage; proceed straight via la ections 1 proceed straight at for ya. Via eHashini stop. Via St H is Clinic, and proceed via Madac straight, at Zenzele Shopping C dadeni Hospital, turn left at Ama on7), via Madoda Shopping En robot enter road to Osizweni ar ni, turn left enter Osizweni Tow yh School. Turn right at KwaMa occeed straight, turn right at roa Station, turn left proceed straigh busing, turn right at Matshekets On the third road from Khuzani va Vilakazi corner house, via 5	ship, turn left enter road between Section Imbongolweni Church, via Khuzani Shop our way stop on road between riverside h ohn Church, turn right at Checkers Shop leni Library, via Beer Wholesale Deport, enter, turn right and turn left via Madade azulu High School, turn right at road inter terprise, turn right at Madadeni Brewery nd Utrecht via nine mile stop, via Blaaubo nship (South), proceed straight via Qhub shu stop. Turn left at Mphazima Restaura d intersection via Osizweni Business are to Top Tank, turn left KwaMbhoko (Sar heni Section, via Kwa Bob Shopping Ce Shopping Centre, turn right via KwaMak Star Centre and Fire Station Osizweni, tu ural area) via Millenium Cash Store.Emp	pping Centre via Methodist nouses and Section 3 turn right at pping Center via Clinic Section 3, via Mazibuye Testing Station. ni Hospital road between Section rsection (road between Section 6 via Moyomuhle Taxi Rank, turn osch area, turn right at pimfundo S. P. School and via ant and Hlanganani Shopping e, via Post Office (Osizweni) and nd Supply Deport) via Long ntre, and Maskophasini, turn left chanya Shopping Center, turn urn right at T.V. Liquor Store.



# transport Department:

Department: Transport Province of KwaZulu-Natal



12.14	ROUTE 13
	IMPONDO/BAHLOKAZI From Newcastle approved Taxi Rank, turn right at Terminus street, turn left at Gurtherland Street, turn right at Scotts Street, via Pick'n Pay Shopping Centre, proceed straight via Capricorna Hotel, enter Boundary Street at Lenoxton Township, proceed via Caltex Garage (Petrol), via Richview Civic Hall, via Bab's Scrap yard, via Ncandu Combined School, turn left at Chemsford Road, via Farmers Association Auction Sale, turn right to Road D502 to Ekuseni Youth Development Centre, enter Chempsford Road, proceed straight. At Chempsford Dam, turn right into Road R621 to Bahlokazi High School. Return with the same Road R621 from Haigh School via Chemsford Water Works. Return with the same route from Gijima School R621, turn right at Chelmsford Dam. Return with the same route to Newcastle approved Taxi Rank.
12.15	ROUTE 14
	MADADENI TO NEWCASTLE
	From P1 Section 7(P) proceed straight to Kwamakhulukhulu Supermarket, turn left at the corner proceed straight, turn right Engulubeni or Kusakusa enter M-Section 7, via Eyakho Shopping Complex proceed straight via Ekhamduze Store, turn left at Lokothwayo Brick & Tile Supply, turn right at EkhamduzeLiquor Store enter L Section proceed, straight turn right, at intersection, enter road between Section 7 (L0 and Section 6, turn left proceed straight, via Amazulu High School, turn left at Eyethu Motors Spares. Proceed straight on road between Madadeni Hospital and Section 6, turn left at Zenzele Shopping Centre enter road between Section 5 Madadeni Hospital, proceed straight turn right enter road Section 5 and open veld, via Cripple Centre, via Circuit Office, via Amajuba Technology Centre proceed straight turn left, via Amajuba College, via Madistrates Office, via Madadeni Police Station proceed straight across robot, turn right on P483 road, to Newcastle, via Matukusa new settlement, turn right Keyway robot enter Asiphephe road proceed straight enter Albert Wessels Drive, via Emabhodini proceed straight via Engine Garage, proceed straight across 4 Way stop turn right at robot into Faraday Street, via Kadbro Vehicle Testing enter Hardwick Street, turn or proceed straight, via Vlam Crescent turn right at Hardwick street proceed straight, turn left Kings Hotel enter Harding Street proceed straight Terminus enter approved Newcastle Taxi rank. Return same route to P1 Section7.
12.16	ROUTE 15
	FROM NEWCASTLE TAXI RANK AND FROM MADADENI SECTION 6 TO VRYHEID
	From Newcastle Taxi Rank in Newcastle proceed straight across Terminus Street, into Voortkrekker Street, turn left at Kirkland street, turn right at Allan Street (Main Street) proceed straight via Arbor Park Suburbs, turn left enter N11 Road proceed straight, turn right into P483 proceed straight turn left at Cavan robot to (pick up point) Section 6 return the same road to Cavan robot, turn left at Robot, enter P483 road, via Osizweni to Utrecht, turn right at Utrecht road intersection enter R34 road proceed.
12.17	ROUTE 16
	NEWCASTLE TO ESTCOURT
	From Newcastle approved Taxi Rank, turn right at Voortrekker, turn left to Kirkland Street, turn right enter Allen Street, turn right to N11, turn left to Helpmekkar, turn to Peters Road, turn right to Colense Road, turn left to R103, enter Alexandra Road, turn right to Harding street enter approved Estcourt Taxi rank. Return with the same route to Newcastle.

		transport Department: Transport Province of KwaZulu-M	latal		GAZETTE LGKZNG44-2016- OCT REGION: ALL
12.18	From New Street, turr Rank retur	TLE TO LADYSMITH castle approved Taxi Ran n right enter Allen Street, n with the same route to	turn right to N11 join Crawch		er Street turn left at Kirkland ter Ladysmith approved Taxi
12.19	From New Kirkland S Road throu	TLE TO PITERMARITZB castle approved Taxi ran treet, turn right enter Alle ugh Industrial, turn right to	URG k proceed across Terminus S n Street, turn left to N11, turn o Colenso Road, turn right to ved Taxi Rank. Return with t	left to Helpmekkar Ro N3, turn left to Church	oad, turn right to Peters Street, turn left to East
12.20	From New into Kirklar right to Pe to Albert R	TLE TO DURBAN castle approved Taxi ran nd Street, turn right enter ters Road, turn right to C	k, proceed across Terminus Allen Street proceed straight blenso Road, turn left to R10 Road enter approved Durba o Newcastle.	, turn right to N11, tur 3, turn left to N3, turn	n left to Helpmekkar, turn left to Alice Street, turn left
12.21	From Mad	NI SHOPPING CENTRE	Centre to all Sections within	Madadeni Township.	Pick and drop to and from
12.22	From Taxi Street, pro Aquamarir Victoria Ro	TLE TAXI RANK TO NEV Rank into Terminus Stre ceed straight turn right at ne Drive, turn right into Ar pad proceed straight via A	VCASTLE TOWNLANDS et turn left at Voortrekker Stra Drakensburg Drive proceed nethyst Road proceed straig Amajuba Lodge, Checkers Sh vith same route to Newcastle	straight, via Monte Vis nt turn right at Drakens opping Centre, turn ri	sta, turn left into sburg Drive, turn left into
12.23	From appr at Kirkland Turn right Proceed si KwaGrace	WCASTLE TAXI RANK 1 oved Taxi Rank in Newca I Street, turn right at Aller into P483 Road via Osizv traight at Blood River pro	TO MONDLO astle proceed straight across Street proceed straight, Via veni to Utrecht, turn right at L ceed straight across R33 Roa d straight on that Road enter	Arbor Park Suburb. T Itrecht Road intersecti ad enter P54 Road to	urn left enter N11 Road, ion enter Road R34 Road. Nquthu, turn left at

X		<b>transport</b> Department: Transport <b>Province of KwaZulu-Natal</b>		GAZETTE LGKZNG44-2016- OCT REGION: ALL
12.24	ROUTE 24	4		
	FROM NE	WCASTLE TAXI RANK TO NQU	THU	
	Kirkland S turn right i Proceed s	treet, turn right at Allen street pro nto P483 Road via Osizweni Road	ceed straight across Terminus Street ir ceed straight, via Arbor Park Suburb, to d to Utrecht, turn right at Utrecht Road oceed across R33 Road enter P54 Roa vcastle.	urn left enter N11 Road then intersection enter R34 Road.
12.25	ROUTE 25 FROM NE	5: WCASTLE TO PAULPIETERSBU	JRG	
	left at Kirk proceed st road proce Stilwater E	land Street, turn right at Allen Stre traight, turn right into P483 via Os eed straight, turn left at Blood Rive	t across Terminus Street into Voortrek tet proceed straight via Arbor Park Sub izweni to Utrecht, turn right at Utrecht I er enter R33 Road and R34 proceed st R33 road to Paulpietersburg turn right eturn same route to Newcastle.	burb, turn left enter N11 Road Road intersection enter R34 raight to Vryheid, turn left at
12.26	ROUTE 2	5: WCASTLE TO PAULPIETERSBU	IRG	
	From New left at Kirk proceed st road proce Stilwater E	rcastle Taxi Rank, proceed straigh land Street, turn right at Allen Stre traight, turn right into P483 via Os eed straight, turn left at Blood Rive	t across Terminus Street into Voortrek et proceed straight via Arbor Park Sub izweni to Utrecht, turn right at Utrecht I er enter R33 Road and R34 proceed st R33 road to Paulpietersburg turn right	burb, turn left enter N11 Road Road intersection enter R34 raight to Vryheid, turn left at
12.27	ROUTE 20	6 ADADENI TO SECTION 6 IN NEW	ICASTLE TO NONGOMA	
	From Mad Osizweni t School, tu Vryheid or straight via	adeni Section 6 proceed straight to Utrecht, turn right at Utrecht Ro rn left at Blood River enter R33 ar n reaching R34 road proceed strai a Driefontein, via Coronation, turn Town proceed straight enter Non	to Cavan Farm robot, turn left road inte ad intersection enter R34 road proceed ad R34 to Vryheid proceed straight at o ght via Bhekuzulu Township enter R69 right enter R618 road via Ngome Fore goma Taxi Rank, return same route to	d straight via Nhlazadelo cross roads before reaching o road Louwsburg, proceed est, via Benedict Hospital to
12.28	ROUTE 2	7: WCASTLE TO EMPANGENI		
	From Mad into Voortr Suburb, tu right at Uti proceed si proceed o straight on	adeni Section 6 and Newcastle Tarekker Street, turn left at Kirkland rrn left into N11 road proceed stra recht Road intersection enter R34 traight via Stilwater BP Garage or n R34 road via Vryheid proceed s	axi Rank. From Newcastle Taxi Rank p Street, turn right at Allen Street procee ight turn right to P483 road via Blaaubo road proceed straight turn left at Blood road to Vryheid, turn right at cross roa traight via Melmoth, turn left at Enkwal d turn right at Boxer Shopping Center o ewcastle	d straight via Arbor Park osch Osizweni to Utrecht, turn driver enter R33 road and R34 ads before entering Vryheid ini Ndundulu Area proceed

X		<b>transport</b> Department: Transport <b>Province of KwaZulu-Natal</b>		GAZETTE LGKZNG44-2016- OCT REGION: ALL
12.29	ROUTE 28 FROM NE	3 WCASTLE TO PONGOLA		
	Street (Ma into R483 Bloodriver before rea intersectio	in Street) proceed straight via Arbo via Osizweni to Utrecht turn right a Road intersection enter R33 and I ching Vryheid proceed on R34 via	across Terminus Street turn left at Kirkla or Park Suburb turn left enter N11 road, it Utrecht road Intersection enter R34 ro R34 proceed straight via Stilwater BP Ga Bhekzulu Township enter R69 road via left enter N2 Road proceed straight enter	proceed straight turn right ad proceed straight turn left at arage turn right at cross road Louwsburg turn left at Road
12.30	ROUTE 42 FROM NE	2 WCASTLE TO NORMANDIEN		
			is Street turn left with Sutherland Street k and drop returning using same route.	turn right with Scott Street to
12.31	ROUTE 43 FROM NE	3 WCASTLE TO UTRECHT		
	turn left to		treet turn left to 34 Kirkland Street and t Road and turn left to Utrecht into Appro	
12.32	ROUTE 48 FROM NE	5 WCASTLE TO DUNDEE		
	Kirkland S enter proc	treet, turn right enter Allen Street,	d across Terminus Street, enter Voortre proceed turn left to N11 proceed straigh eft to Dundee enter Landman Street turr tle.	t turn left to R621 via NDH
12.33	ROUTE 44 FROM NE	4 WCASTLE TO QWAQWA		
	turn left to		ter and turn left 34 Kirkland Street and to the Gravel Road R722 and turn right R urn using the same route.	

		transport Department: Transport Province of KwaZulu-Natal		GAZETTE LGKZNG44-2016- OCT REGION: ALL
1) 3)	Applicant: ID NO. 5510		2) 4)	Gazette Number: LGKZNG44-2016-OCT Applicant Address: LOT 1277 HONEYRICH WESTRIDGE PARK NEWLANDS WEST KWAZULU NATAL KWA-ZULU NATAL 4037
5) Existing Licence Holder: NOT APPLICABLE ID NO. NOT APPLICABLE			6)	Existing Licence Holder Address: NOT APPLICABLE
7)	Type of app	blication: NEW OPERATING LICENCE	8)	Operating Licence Number: LKNKZN0123385
9) 11)		DE: MINIBUS REATER NORTH	10)	1 X 15 (SEATED) + 0 (STANDING)
12.1	From Ne Newland i.Right in Berea R Alice Str Field Str (RE RES ii.Right ir Road,int Field Str and proc (RESTR (RE RES	Is West Drive rght into Inanda Road (M21) and a to the N2 left into Umgeni Road, right into Alpino bad North into Old Dutch Road into Alice Street eet right into Soldiers Way, right into Pine Street eet. ICTED FROM PICKING UP ON FORWARD LE STRICTED FROM SETTING DOWN ON RETUI noto the N2 left into Umgeni Road (M19)OR alon to Umgeni Road, Soldiers Way, right into Pine Str eet OR proceed along Field street, left into Que teed to Rank No.69 on Alice Street. ICTED FROM PICKING UP ON FORWARD LE STRICTED FROM SETTING DOWN ON RETUI	along a e Road and pi t,right i G BET RN LEC g Inand reet,rig en Stro G ALC	I into Brickfield Road left into Ramsay Avenue, into roceed to Rank No.69 on Alice Street OR along into Field Street and proceed to the Taxi stop on WEEN ALPINE ROAD AND BRICKFIELD ROAD) G BETWEEN ALPINE AND BRICKFIELD ROAD) da Road, into Sea Cow Road, right into North Coast ht into Field Street, and proceed to the Taxi stop on eet, right into Russel Street, right into Alice Street ONG UMGENI ROAD)
12.2	iii. From F N3,into t and cont ALTERN iv. From f N3into tt continue 1.4. A FROM T INTO LE LEFT IN NEWLAI ALTERN 1.5.FRO ALBERT UMGEN OR 1.5.1.INT	he N2,left into the M19 off ramp.left into Inanda inue along any of the Newlands West route to N IATIVE he Taxi Stop on Field Sreet.along Field Street,l	Road, Newlan eft into Road,le /lands/ TIELD S INTO DA RO/ DA RO/ NY OF	Leopond Street,into Canongate Road, intothe fft into Newlands west Drive OR Briardale Drive and Westridge. STREET LEFT N3, INTO N2, AD, LEFT INTO THE NEWLANDS WEST ROUTES TO LD STREET INTO ST ROAD [INTO
12.3	1.From N Housing	vewlands west (Castlehill area//Milarina Drive,v	ive,righ	t into Inanda Road, right into the N2, into N3, into



Department: Transport **Province of KwaZulu-Natal** 



**REGION: ALL** 

#### 12.4 ROUTE 3.

From Newlands West "B5",into Castlehill Drive,left into Hilldale Drive,right into Briardale Drive,right into Inanda Road,right into the N2,along into the N3,along the N3 into Berea North,into Old Dutch Road,into Alice Street,and proceed to Rank No.69 on Alice Street.

# **CONTINUES ON PAGE 386 - PART 4**

This gazette is also available free online at www.gpwonline.co.za



KwaZulu-Natal Province KwaZulu-Natal Provinsie

ISIFUNDAZWE SAKWAZULU-NATALI

## Provincial Gazette • Provinsiale Koerant • Igazethi Yesifundazwe


(Registered at the post office as a newspaper) • (As 'n nuusblad by die poskantoor geregistreer) (Irejistiwee njengephephandaba eposihhovisi)

### PIETERMARITZBURG

Vol. 10

10 NOVEMBER 2016 10 NOVEMBER 2016 10 KULWEZI 2016 No. 1753

Part 4 of 4



		transport Department:		GAZETTE LGKZNG44-2016-
4		Transport Province of KwaZulu-Natal		OCT REGION: ALL
1)	Application	Number: APP0082307	2)	Gazette Number: LGKZNG44-2016-OCT
3)	Applicant: SI ID NO. 77101	ME SITHEBE 15313089	2) 4)	Applicant Address: P O BOX 15107
	Association:	OSIZWENI TAXI ASSOCIATION		OSIZWENI KWAZULU-NATAL 2952
5)	Existing Lice ID NO. 63022	e <b>nce Holder:</b> AP BHENGU 175590085	6)	Existing Licence Holder Address: P O BOX 52124 KWA-ZULU NATAL 2952
7)		ication: NORMAL TRANSFER	8)	Operating Licence Number: LGKZN0103000557
9)	Vehicle Type		10)	1 X 15 (SEATED) + 0 (STANDING)
11) 12.1				
	<ul> <li>(Bob's Shopping Complex).(a) Turn left to Khuzani Shopping Complex on the intersectionturn left to Msomi, proceed and turn right to Makhanya Road,proceed till intersection and turn right Five Star ShoppingCentre, turn left to Xolani High School Road, proceed tillintersection and turn right to Empompini Centre then turnleft to (R34) Newcastle Road.(b) Turn right to Long Homes Area, proceed and turn left to TopRank,proceed until Valley Cafe intersection and turn right Police Station Road and on the intersection turn left toWard Six, Zamazama, proceed till Makhasana intersection andturn right,proceed and turn left to Empompini, turn left to(R34)Newcastle Road.(c) Proceed to Osizweni High School turn left and turn right toTop Rank, proceed till Valley Cafe intersection, proceedtill Egagasini General Dealer, Phumla Mqashi General Dealer,Makhasana General Dealer proceed and turn left to EmpompiniArea and turn left to (R34)Newcastle Road.To Newcastle.(a) Proceed from Mathukusa Intersection with (R34) NewcastleRoad till N11 (National Road)turn to left to N11 then turnright to Ladysmith Road, Allen Street and turn left to kirkland Street turn right to Voortrekker and to toNewcastle terminus and return.</li> <li>(b) Proceed from Mathukusa Intersection with (R34) NewcastleRoad till Intersection turn right to N11 (national Road) andproceed till the left off-ramp to Albert Wessel Drive andproceed to the third intersection and turn right to Ladysmith Road, Allen Street and turn left to eitherMurchison or Kirkland Street turn right to Voortrekker Roadto Newcastle Terminus and return along the reserve route toOsizweni.CONDITIONS: NO PICKING UP OR DROPPING OFF ON THE N34 AND N11</li> </ul>			
12.2	3.TO Kwa Mdakane TerminusSTARTING POINTFrom Top Rank to move between Osizweni and Lekkerwater Area till you cross the Bridge of Ntendeka River. Continue and move between Mafahlawane and (42) or Inverness Area. Proceed till Skraam area near Ramlan Store and proceed till you cross Mbabane River near Spookmill Farm and proceed till Springboklaagte, proceed till Blackbank primary School, Fairbreeze Primary School and Kilkeel Primary School, proceed till Annievale area till Mdakane Terminus and back to Osizweni.			
12.3	<ul> <li>(a) Seveni</li> <li>Asiphephe</li> <li>Gutenberg</li> <li>proceed a</li> <li>Industria S</li> <li>Street turr</li> <li>turn left to</li> <li>Osizweni.</li> <li>(b) (i)Proc</li> <li>then turnri</li> <li>Newcastle</li> <li>(ii)Proceed</li> <li>Road) and</li> <li>to Ladysm</li> </ul>	Road till Albert Wessel Drive on the third inter p Road and turn left to Stephenson Street, pro- nd turn right to Albert Wessel Drive intersection Street, proceed till intersection near cemetery a left to either Harding Street or Murchison Stre- Kirkland Street and turn right to Voortrekker F eed from Mathukusa Intersection with (R34) N ght to Ladysmith Road, Allen Street and turn I Terminus and return. d from Mathukusa intersection with (R34) New proceed till the left off-ramp to Albert Wessel	rsection ceed ti n,then and tur eet on Road a lewcas eft toK rcastle Drive	Il intersection and turn left to marconi Drive,

X		transport Department: Transport Province of KwaZulu-Natal		GAZETTE LGKZNG44-2016- OCT REGION: ALL
12.4		LE SUBURBS (EMAKHISINI)	LOADED AND OFF-LOADED ANYW	HERE AT THEIR REQUEST
	Street, pro Tugela Dri right to Dra	ceed until Drakensberg Road inters ve and turn right to Von Eck Street, akensberg Road, on the intersection	From Terminus turn left to Voortrekke ection and turn right to Drakensberg Re turn left to Aqua-Marine Street and turn turn to Victoria Road, proceed till Hard tion turn right to Voortrekker Street, pro	bad, proceed and turn left to n right to Amethys Street turn lwick Street intersection and
12.5		LE TO VRYHEID		
	continue a Vryheid co TABLE : A	long Ladysmith Road, left into R23 ntinue along Kerk Street to the Stat S AND WHEN REQUIREDTARIFF TLE AND VRYHEID NO PERSONS	trekker Street left into Murchison street right into Utrecht Road right into R34 le ion Taxi Rank in Vryheid and return ov : AS PER AGREEMENT RESTRICTIC WILL BE PICKED UP AND ALSO BET	ft at Blood River to R34 into er the same route. TIME N : BETWEEN
12.6	LONG DIS	TANCE NEWCASTLE TO BENON	I AND BACK	
	Kirkland S (No picking Street and Standertor turn left to proceed an Avenue tu turn right to right to Pa Street and right to Liv turn left to	reet and turn left to Allen Street. Pro g up or dropping off in Volkrust). Fro turn left to Dan Pienaar Street and b). Proceed till Botha Street, Stande R23 to Heidelberg (No picking up of nd turn left to N17 and turn left to R n right to Springs Taxi Rank (Drop o Second Street and turn left to Fou Il Kruger and turn left to Main Reef turn right to Benoni Station Taxi Ra erpool Road and turnleft to Lancast Commissioner Street and turn left to	From Terminus turn left to Voortrekker oceed till off-ramp and turn left to N11 ( om N11 proceed till Langsnek Street, Vo turn right to R23 to Standerton (No pick rton. Proceed till Handel Street and pro r dropping off in Heidelberg), R42 past 29 to Springs and turn left to Ermelo Ro off on forward journey only). From there rth Avenue and proceed till R29. Proce Road and turn left to Wilsteard Avenue ank. From Benoni Station Taxi Rank tur er Road, turn right to Birmingham Road o Van Dyk Road. Turn right to Barry Ma orward journey via Heidelberg, Stander	National Road) to Volksrust olksrust. Proceed till Joubert king up or dropping off in loceed till Lombard Street and Nigel, R51 to Springs, load. Proceed till Second e turn right to First Street and led till R51 to Benoni and turn e and turn left to Harpur Eve in to Luton Road and turn d turn right to Lincoln Street arais Road and turn right to

		<b>transport</b> Department: Transport Province of KwaZulu-Natal		GAZETTE LGKZNG44-2016- OCT REGION: ALL
1)	Application	Number: APP0082309	2)	Gazette Number: LGKZNG44-2016-OCT
3)	Applicant: B ID NO. 69012 Association: ASSOCIATIO	295485083 KWA-MASHU TAXI OWNERS	4)	Applicant Address: E 568 NTOMBELA ROAD P O KWAMASHU KWA-ZULU NATAL 4360
5)		ence Holder: NOT APPLICABLE APPLICABLE	6)	Existing Licence Holder Address: NOT APPLICABLE
7)	Type of appl	ication: NEW OPERATING LICENCE	8)	Operating Licence Number: LKNKZN015837
9)	Vehicle Type	e: MINIBUS	10)	1 X 15 (SEATED) + 0 (STANDING)
11)	Region: GRE	EATER NORTH		
12.1	<ol> <li>Route 1.A Kwa-Mashu Township to Durban Inwards: From Kwa-Mashu taxi Rank to Durban Kwa-Mashu Taxi Rank, into Malandela Road, into Inanda Road, into Inanda Highway, right into N2, into Western Freeway (N3) along the Western Freeway (N3), left into Berea Road North, into Old Dutch Road, Alice Street, right into Grey Street, left into Commercial, left into Field Street to Soldier's Way Taxi Rank. ALTERNATIVELY: From Commercial Road, right into Gardner Street, right into Pine Street to Western Freeway. Outwards: From Durban back to kwa-Mashu From Soldier's Way Taxi Rank, to Field Street, left into Leopold Street, to Cannongate Road, into Western Freeway (N3), into N2, Inanda Road Off-ramp, Inanda Highway, Malandela Road.</li> </ol>			
	Road, into (N3), left t Field to So ALTERNA 2.2 K & J Nkonjane left into M into Indan to Berea F to Soldier' ALTERNA 2.3. L & M Bhejane F into Malar along to V into Comr ALTERNA ALTERNA ALTERNA ALTERNA Road, into Inanda Ro Freeway ( Commerc	Road, right into Isigwegwe Road, into Isiping o Inanda Road, into Inanda Highway, right int o Berea Road North, Old Dutch Road, Alice oldier's Way Taxi Rank. TIVELY:From Commercial Road, right Gard, TIVELY: Malandela Road, M25, N2, into We Road, left into Sigwaca Road, right into Phot khiwane Road, right into Nyala Road, into Ur da Highway, right into N2 into Western Freev Road North, into Old Dutch Road, Alice Street s Way Taxi Rank. TIVELY: Malandela Road, M25, N2, into We thiwane Road, right into N2 into Western Freev Road North, into Old Dutch Road, Alice Street s Way Taxi Rank. TIVELY: From Commercial Road, right into C TIVELY: Malandela Road, M25, N2, into We I: Road, right into Hlobane Road, left into Luthu dela Road, into Inanda Road, into Inanda Hi Vestern Freeway (N3), left to Berea Road, into TIVELY: From Commercial Road, right into We TIVELY: From Commercial Road, right into TIVELY: Malandela Road, M25, N2, into We TIVELY: Malandela Road, M25, N2, into We MIVELY: Nyala Road, left into Phithi, into Md Mkhwanazi Road, left into Makhathini Road pad, intoInanda Highway, right into N2 into W N3), left to Berea Road North, into Old Dutch ial, left into Field Street, to Soldier's Way Tax	o N2, in Street, r Iner Streestern Fr Inter Stern Fr Inter Streestern Fr Inter Strenger Inter Stern Fr Inter St	ad, right into Mpangele Road, left into Mcaka Road, Road, right into Malandela Road, Inanda Road, ) East bound, along to Western Freeway (N3), left ito Grey Street, left into Commercial, left into Field, Street, right into Pine Street to Western Freeway. reeway (N3). right into Zulu Road, left into Ntombela Road, right right into N2 Western Freeway (N3) East Bound, utch Road, Alice Street, right into Grey Street, left ank. Street, right into Pine Street to Western Freeway. reeway (N3). d, Nyala, into Mbondwe Road, right into Sibisi o Mlangeni Road, left into Ntombela Road into Freeway (N3) East Bound, along to Western Alice Street, right into Grey Street, left into
	ALTERNA		Gardner	Street, right into Pine Street to Western Freeway. eeway (N3).



		transport Department: Transport Province of KwaZulu-Natal		GAZETTE LGKZNG44-2016- OCT REGION: ALL
1)	Application N	lumber: APP0082310	2)	Gazette Number: LGKZNG44-2016-OCT
3)	Applicant: SF ID NO. 54101 Association:		4)	Applicant Address: P O BOX 40420 REDHILL 4071
5)	Existing Lice ID NO. 52071	nce Holder: RT DLAMINI 55581081	6)	Existing Licence Holder Address: P.O BOX 40420 REDHILL 4310
7)	Type of appli	cation: DECEASED TRANSFER	8)	<b>Operating Licence Number:</b> LGKZN1403000706
9)	Vehicle Type	: MINIBUS	10)	1 X 15 (SEATED) + 0 (STANDING)
11)	Region: GRE	ATER NORTH		
12.2	Into M27, Along M27, Turning Right Into Un-Named Road And Proceed To Congo And Return Along The Same Route Turning Left Into M27, Along M27, Turn Left Into Mr93, Along Mr93, Into Kwamashu Highway (M25), Into North Coast Road (R12), Into Umgeni Road,-(Into Soldier's Way And Proceed To Soldier's Way Taxi Rank), Or (Right Into Leopold Street, Right Into Warwick Avenue, Into Centenary Road, And Proceed To Centenary Road Taxi Rank). Alternatively Umgeni Road,-(Left Into Argyle Road, Right Into Brickhill Road, Into Point Road, Right Into Bay Terrace, Right Into Stanger Street, Left Into Ordnance Road, Left Into Soldier's Way, Right Into Queen Street, Right Into Field Street And Proceed To Soldier's Way Taxi Rank).Soldier's Way, Right Into Queen Street, Into Russel Street, Left into Leopold Street, Right Into Warwick Avenue, Into Centenary Road And Proceed To Centenary Road Taxi Rank. Soldier's Way, Right Into Warwick Avenue, Into Centenary Road And Proceed To Centenary Road Taxi Rank. Soldier's Way, Right Into Pine Street, Into Russel Street, Left Into Leopold Street, Right Into Warwick Avenue, Into Centenary Road And Proceed To Centenary Road Taxi Rank. Right Into Leopold Street, Right Into Warwick Avenue, Right Into Alice Street, Right Into Soldier's Way And Proceed To Soldier's Way Taxi Rank. 1.8 EMTSHEBHENI TO DURBAN VIA NAMIBIA (INANDA): NAMIBIA TO DURBAN			
12.3	<ul> <li>From The Starting Point At Emtshebheni Taxi Rank On M25/Mr93, Along Mr93 Around The Circle, Proceed Straight Passing Inanda Police Station, Along Newlands Express Way, Turning Into F16 Tree Road, Along F16 Tree Road, Turning Left Into An Un-Named Road To Namibia, Continue Along An Un-Named Road, Turn Right Into F16 Tree Road, Right Into Newlands Express Way, Along Newlands Express Way, Into Mr93, Along Mr93, Into Kwamashu Highway (M25), Along M25, Turn Right Into N2, Along N2, Left Into M21 Off-Ramp, Continue Along The Off-Ramp To The Intersection With M19 (Umgeni Road), Left Into M19, Into Umgeni Road (R102), Along Umgeni Road And Continue As Per (1.4) Or (1.5) Above.</li> <li>2. EMTSHEBHENI TO UMHLANGA ROCKSFROM EMTSHEBHENI TAXI RANK ON M25/MR93, ALONG MR93, INTO KwaMASHU HIGHWAY (M25), ALONG THE M25, LEFT INTO THE N2, ALONG THE N2, LEFT INTO AN OFF-RAMP TO THE M41, RIGHT INTO THE M41, ALONG THE M41, LEFT INTO AN OFF-RAMP TO UMHLANGA ROCKS DRIVE, LEFT INTO UMHLANGA ROCKS DRIVE, INTO LIGHTHOUSE ROAD, LEFT INTO</li> </ul>			
12.4	TANAGER ROUTE 4 FROM AN Into MR93 Into The N Centenary Rank And RETURN I 4.1. From same Rout 4.2. From A Starting Po 5. From Ar Into MR93	Y OF THE ABOVE ROUTES IN 1 TO DURB Along MR93, Into Kwamashu Highway (M2 3 On Ramp, Along The N3, Into Old Dutch R Road Taxi Rank) Or (Into Alice Street, Right Return As Follows: ROUTES: Centenary Road Taxi Rank Return to Wester te In Reverse. Soldiers Way Taxi Rank Into Pine Street and bint As In 4.1 by Of The Above Starting Points to Durban :	TANAG AN: VIA 5), Alon coad ? (( 1 Into Sc m Freev I Procee Via Nor	ER WAY. A SPHAGHETTI JUNCTION. Ig M25 Turn Right Into The N2, Along The N2, Left Left Into Centenary Road And Proceed To oldiers Way and Proceed To Soldiers Way Taxi way, M3 and Return to starting point Along The ed To The Western Freeway (N3) and return to the

		transport Department: Transport Province of KwaZulu-Natal	GAZETTE LGKZNG44-2016- OCT
12.5	From Emts into the N2 to Umhlan approved RETURN UMHLANG From an a Road, into ALTERNA Right into KwaMashi Taxi Rank ALTERNA Umhlanga along the RESTRIC No setting	BHENI TO UMHLANGA ROCKS shebheni Taxi Rank on M25/MR93, along MR93, i 2, along the N2, left into an off-ramp to the M41, ri ga Rocks Drive, left into Umhlanga Rocks Drive, i Taxi Rank in Tanager Way. ROUTE: GA ROCKS TO EMTSHEBHENI pproved Taxi Rank in Tanager Way, along Tanag Umhlanga Rocks Drive, .TE 1 the on-ramp to the M41, along the M41, left into th u Highway (M25), right into KwaMashu Highway, a on M25/MR93. .TE 2 Rocks Drive, right into Blackburn Road, right into M25, into MR93 and proceed to Emtshebheni Tax TION	along M25, into MR93, and proceed to Emtshebheni North Coast Road, into KwaMashu Highway (M25),
12.6	ALONG M ROAD, TU	CO DEPORT TO DURBAN VIA MSHAYAZAFE FI 25, TURN RIGHT INTO KWAMSHAYAZAFE (OL JRNING RIGHT BEFORE DEPART, PROCEED A RIGHT INTO M25 AND PROCEED AS IN (1.4) (	LONG THE NARROW ROAD AND RETURN
12.7	PUTCO D M25, PAS LEADING GROUND	EPORT/SPORTS GROUND/SAWOTIFROM EM SING SHEMBE MEMEORIAL/KwaMAWULA, TU TO THE OLD PUTCO DEPORT, ALONG THIS R , CONTINEU PASSING KwaSAWOTI, AT THE T- ON WHICH BECOMES WESTHAM DRIVE, TUR	SHEBHENI TAXI RANK ON M25/MR93, ALONG
12.8		BHENI TO DURBAN VIA EMACHOBENI(INANDA	)/GWALA'S HOUSE
	CIRCLE, F (D138), AI (ETHEMB NEWLANI RETURN (M25), AL ROAD), A NORTH C	PROCEED STRAIGHT PASSING INANDA POLIC LONG NEWLANDS EXPRESS WAY, TURNING L ENI) STORE TO EMEPHENI AND RETURN ALO DS EXPRESS WAY, PROCEED ALONG NEWLA ALONG NEWLANDS EXPRESS WAY, INTO MR	NDS EXPRESS WAY TO GWALA'S HOUSE AND 93, ALONG MR93, INTO KWAMASHU HIGHWAY TO M25 OFF-RAMP, (LEFT INTO M21 (INANDA IT INTO NORTH COAST ROAD, RIGHT INTO RAMP, TURN LEFT INTO M19 (UMGENI ROAD)
12.9	3.1. FROM RIGHT IN ROAD, IN AND TO A OR 3.2. RIGH ALONG T	TO KWAMASHU HIGHWAY (M25), INTO MR93 A NY OF THE STARTING POINTS MENTIONED II T INTO FIELD STREET, LEFT INTO LEOPOLD S	TO UMGENI ROAD (R102) INTO NORTH COAST AND PROCEED TO EMTSHEBHENI TAXI RANK IN THE FORWARD JOURNEY. INTO CANNONGATE ROAD INTO THE N3, THE N2, LEFT INTO KWAMASHU HIGHWAY (M25),

	transport         Department:         Transport         Province of KwaZulu-Natal	GAZETTE LGKZNG44-2016- OCT REGION: ALL
12.10	3.3. FROM CENTENARY ROAD TAXI RANK: RIGHT INTO MARKET ROAD, LEFT INTO ALICE STREET, LEFT INTO ALBEF ROAD, INTO NORTH COAST ROAD, INTO KWAMASHU HIGHWAY (M25) INT EMTSHEBHENI TAXI RANK AND TO ANY OF THE STARTING POINTS MENT JOURNEY IN REVERSE. OR 3.4. RIGHT INTO MARKET ROAD, ALONG MARKET ROAD, RIGHT INTO LEC CANONGATE ROAD, INTO THE N3 ALONG THE N3 (WEST BOUND), INTO T INTO KWAMASHU HIGHWAY (M25), ALONG THE M25 AND PROCEED A IN ( THE STARTING	TO M93, PROCEED TO TIONED ON THE FORWARD OPOLD STREET, INTO THE N2 ALONG THE N2, LEFT
12.11	ROUTE 5 FROM ANY OF THE ABOVE STARTING POINTS TO DURBAN:VIA NORTH CO MR93, into kwaMasuh Highway (M25) along M25,into North Coast Road, into ur (1.4)or(1.5)	
12.12	1. MTSEBHENI TO DURBAN VIA EKUKHANYENI 1.1 EKUKHANYENI TO DURBAN FROM EMTSHEBHENI TAXI RANK(DESPATCHING POINT)ONM25/MR93, AL CIRCLE, PROCEED AND TURNING RIGHT INTO M27, ALONG M27 AND PRO RETURN ALONG M27, TURNING LEFT INTO MR93, ALONG MR93, INTO KWA ALONG M25, RIGHT INTO N2, ALONG THE N2, TURNING LEFT AT THE OFF LEFT INTO INANDA ROAD, INTO SEA COW LAKE ROAD, RIGHT INTO NORT UMGENI ROAD AND CONTINUE AS PER(1.4) OR (1.5)BELOW, PICKING UP ROUTE.	OCEED INTO EKUKHANYENI, MASHU HIGHWAY(M25), F-RAMP TO M21(INANDA ROAD), TH COAST ROAD, INTO
12.13	1.2 AMATIWE(SS) INANDA TO DURBAN FROM EMTSHEBHENI TAXI RANK ON MR25/MR93, ALONG MR93, AROUND TURNING RIGHT INTO M27, AND PROCEED TO AMATIKWE(SS), AND RETU INTO MR93, ALONG MR93, INTO KwaMASHU HIGHWAY(M25), ALONG M25, LEFT INTO INANDA ROAD (M21) OFF-RAMP, LEFT INT INTO INANDA ROAD SEA COW LAKE ROAD, RIGHT INTO NORTH COAST ROAD, INTO UMGENI (1.4) OR (1.5) BELOW.	JRN ALONG M27, TURN LEFT , RIGHT INTO N2, ALONG N2, D, ALONG INANDA ROAD, INTO
12.14	1.3 NYONI THWELENYE TO DURBAN FROM EMTSHEBHENI TAXI RANK ON MR25/MR93, AROUND THE CIRCLE, ALONG M27, PASSING HLOLOHOLO AND PROCEED ALONG ROAD TO NYO RETURN TO M27, ALONG M27, LEFT INTO MR93, ALONG MR93, INTO MR93 (M25),ALONG M25, RIGHT INTO THE N2,LEFT INTO INANDA ROAD(M21) OF ROAD, ALONG INANDA ROAD, INTO SEA COW LAKE ROAD, RIGHT INTO N UMGENI ROAD AND CONTINUE AS PER (1.4) OR (1.5) BELOW.	ONI THWELENYE, AND 36, INTO KwaMASHU HIGHWAY FF-RAMP, LEFT INTO INANDA
12.15	1.4 MTSHEBHENI TO DURBAN VIA NGOQOKAZI: NGOQOKAZI TO DURBAN FROM THE STARTING POINT AT EMTSHEBHENI TAXI RANK ON MR25/MR9 CIRCLE, TURNING RIGHT INTO M27, ALONG M27, LEFT INTO MR93/M25, A HIGHWAY(M25), TURN RIGHT INTO N2, ALONG THE N2, TURN LEFT INTO RAMP, LEFT INTO M21, INTO SEA COW LAKE ROAD, RIGHT INTO NORTH ( WAY AND PROCEED TO SOLDIER'S WAY TAXI RANK, OR RIGHT INTO LEC WARWICK AVENUE, INTO CENTENARY ROAD AND PROCEED TO CENTEN	LONG M25, INTO Kwa-MASHU THE M21 (INANDA ROAD)OFF- COAST ROAD, INTO SOLDIER'S DPOLD STREET, RIGHT INTO

-

		transport Department: Transport Province of KwaZulu-Natal		GAZETTE LGKZNG44-2016- OCT REGION: ALL
1)	Application N	lumber: APP0082311	2)	Gazette Number: LGKZNG44-2016-OCT
3)	ID NO. 680912	M HLONGWANE 25798080 TSHELIMNYAMA MARRIANHILL TAXI ASS.	4)	Applicant Address: P O BOX 10628 MARIANHILL, PINETOWN KWAZULU-NATAL
				3601
5)	Existing Lice ID NO. NOT A	nce Holder: NOT APPLICABLE PPLICABLE	6)	Existing Licence Holder Address: NOT APPLICABLE
7)	Type of appli	cation: NEW OPERATING LICENCE	8)	Operating Licence Number: LKNKZN0124674
9)	Vehicle Type	: MINIBUS TAXI	10)	1 X 9-16 (SEATED) + 0 (STANDING)
11)	Region: DUR	BAN WEST		
12.1	MAWOSI: Richmond Westmead point/ drop Road beco Pinetown 1 Anderson 3 points usin	1.1 Forward Route:From Tshelimnyama Taxi Road (M1). Drive along and then turn left into Road and left into Emmaus Road. Drive along -off point and proceed along Emmaus Road, t ming Old Main Road (M31). Turn right into An I.2 Return Route back to the starting point at T Street and left into Old Main Road (M31) beco g the forward route in reverse.	Rank f Alexa g the r urn rig iderso Shelir ming l	HELIMNYAMA TO PINETOWN, VIA EMMAUS turn left into Abbot Francis Road, then left into inder Road and left into Albert Road. Right turn into residential area at Emmaus to a designated pick-up th into Westmead Road, then left into Richmond in Street and proceed to Anderson Taxi Rank in innyama: From Anderson Taxi Rank turn left into Richmond Road, drive backwards to all drop-off
12.2	above. Alo and then le		l Road Gillits	l, left again into Aubrey Road. Left into Gillits Road Road, turn right into Swanfield Road and right again
12.3	Francis Ro drive along into Lance Route: "Fro N3 Freewa	ad then left again into Richmond Road (M1), r y N3 and turn left into Berea Road North, right rs Road then right into Wills Road and left into om Rank 107 along Warwick Avenue and turn	ight tu into B Warw left in	the same route in 1 above turn left into Abbot irn into an on ramp to N3 Freeway towards Durban, otanic Gardens, left into Berea Road and turn left vick Avenue and park in Rank No.107."3.1 Return to Cannongate Road, right joining an on ramp into ichmond Road (M1) and drive back to the starting

2			<b>transport</b> Department: Transport Province of KwaZulu-Natal			GAZETTE LGKZNG44-2016- OCT REGION: ALL
1)	Ар	plication N	lumber: APP0082312	2)	Gazette Number: LG	KZNG44-2016-OCT
3)	ID I	plicant: LA NO. 39121 sociation:		4)	Applicant Address: P.O BOX14319 MADADENI 2951	
5)		isting Lice NO. 38011	nce Holder: S NKOSI 85224084	6)	Existing Licence Hol P O BOX 10211 MADADENI KWA-ZULU NATAL 2951	der Address:
7)	Ту	pe of appli	cation: DECEASED TRANSFER	8)	Operating Licence N	umber: LKNKZN0118605
9)	Vel	hicle Type	: NOT AVAILABLE	10)	1 X 15 (SEATED) + 0	(STANDING)
11	) Re	gion: AMA	JUBA			
12		between S Clinic and straight tur Amajuba E intersection (Mastukus Allen Street Kirkland Si same route OR Turn right a heavy eng via Kardbro straight,tur Street,turn Rank retur	From KwaHofina Canan Section new settleme ection 3 and Riverside Housing at four way sto Taxi Rank,turn right at Section 1 Rank proceed nleft at Lutheran Church proceed straighr turn District Office Ikhwezi Section and via SAPS St n,turn right at the robot crossing Ingagane Rive a) robot proceed straight via Railway Station K et to Newcastle,via Arbor Park Town Houses,p treet,turn right at Voortrekker Street proceed s to Madadeni Township. at Keyway Motors robot into Albert Wesswls R ineering industry),proceed straight Engen Gara o Testing Station,turn right enter Hardwick Stree n right at BP Garage and Bradrows Furthers,ir right into Voortrkker Street proceed straight an n with same route to Madadeni Township.	op pro d straid right a ation I er via I carboc roceed traight oad vi age via eet,tur nto Alle	ceed straight via Metho ght turn left at KwaMava at Embongolweni Churc Madadeni at robot turn i Matukusa New Townsh hem,turn left enter Road d on Allen Street enter N across Terminus Stree a Emabhodini(Newcash a Four way stop procee n left at Kings Hotel into en Street proceed straig	dist Church via Section 1 uso Corner house proceed h,via BP Garage via right to Ingagane ip at Keyway Motors d N11 and turn right into Newcasle,turn left at t Taxi Rank return with e Textile Industries and d straight,turn right at robot o Harding Street proceed ght,turn left at Kirklands
12		ROUTE 1				
		MADADEN	II TO NEWCASTLE			
		Section 3 a Taxi Rank, turn left at District Off right at the (Matukusa Allen Stree Kirkland Si the same r OR Turn right a heavy eng robot via K proceed st Kirkland Si	Hofina eCanan Section new settlement housin and Riverside Housing at four way stop proceed , turn right at Section 1 rank proceed straight, t Lutheran Church proceed straight, turn right E ice Ikhwezi Section and via SAPS Station Mad robot crossing Ingagane River via Railway Station robot proceed straight via Railway Station Ka et to Newcastle, via Arbor Park Town Houses, treet, turn right at Voortrekker Street proceed s oute to Madadeni Township. at Keyway Motors robot into Albert Wessels Ra ineering industry. Proceed straight via Engine fardbro Testing Station, turn right enter Hardwi raight, turn right at BP Garage and Brad lows 1 treet, turn right into Voortrekker Street proceed Taxi Rank. Return with same route to Madaden	ed stra urn lei mbon dadeni ation N arboch procee straigh oad via Garag ck Str Furnis I straig	ight via Methodist Churd ft at KwaMavuso Corne golweni Church, via BP at Robot, turn right to In Matukusa New Townshi em, turn left enter Road ed on Allen Street enter t across Terminus Street a Emabhodini (Newcast le. Via Four way stop pr eet, turn left at Kings Ho hers, into Allen Street p ght across Terminus Str	ch via Section 1 Clinic and r house proceed straight, Garage, via Amajuba ngagane intersection, turn p at Keyway Motors d N11 and turn right into Newcastle, turn left at et Taxi Rank. Return with the Textile Industries and roceed straight, turn right at btel into Harding Street roceed straight, turn left at
			Taxi Rank. Return with same route to Madader			



Department: Transport **Province of KwaZulu-Natal** 



12.3	ROUTE 2
	From Madadeni Library and Community Hall, turn left via Beer Wholesale, turn right at robot, and proceed via Amajuba College via Magistrate Office. OR
	From Madadeni Library, turn right to Road intersection between Section 2 and 3, turn left via KwaSbali Tavern (between 2 and 3), turn left Methodist Church, proceed via Section 1 Clinic via Khuzani Shopping Centre, proceed straight via BP garage, via Amajuba District Municipality Office, via Ikhwezi Section/Police Station, Turn right at Robot, turn right to Ingagane Road intersection. Turn right at the robot crossing Ingagane River; via Matukusa New Township at Keyway Motors (Matukusa) robot proceed straight via Railway Station Karbochem. Turn left enter Road N11 and right into Allen Street to Newcastle via Arbor Park Town houses, proceed on Allen Street enter approved Newcastle Taxi Rank. Return with the same route to Madadeni Township.
12.4	ROUTE 3
	From Madadeni High School turn right at eMatsheni Amhlophe via eNyokeni Section 3, turn left Vodacom Containers via Bhekukuphiwa Restaurant, left at eHashini Stop via St John Church, turn right towards Shoprite Centre, right at Clinic No.7, via KwaSbali Tavern, turn left at Methodist Church, via Clinic No.1 at Section 1 via Section1, turn left at BP Garage, via Amajuba Municipality Office, via Ikhwezi Section, via Madadeni Police Station, turn right at robot, right at Ingagane intersection Robot, enter Road 0483 from Utrecht, Osizweni to Newcastle, turn right at Keyway Motors to Emabhodi, via Protection Service turn enter right Allen Street at keyway Motors proceed straight, via Railway Station via Karbochem off-ramp turn left enter N11, turn right at Allen Street to Newcastle, proceed on Allen Street, turn left at Kirkland Street, turn right at Voortrekker Street, proceed across Terminus Street enter approved Newcastle Taxi Rank. Return with same route to Madadeni Township. OR ALTERNATE: ROUTE 3 Starting point same as above but at Keyway Motors proceed straight, via Railway Station, via Karbochem off- ramp, turn left enter N11, Turn right at Allen Street to Newcastle, proceed straight via Arbor Park Suburbs proceed along Terminus Street enter Newcastle approved Taxi Rank. Return same route to Madadeni Township.
12.5	ROUTE 4
	From KwaBester (turn off to Iscor), via Hostel, via Egesini, right at road intersection, right at Zenzele T-junction (between 4 and 5), via Wall to Wall shop, via Surgery, via Ezincwadini, via Mazibuye Testing Station, left of right via Amajuba College, via Magistrates Office, via Police Station, turn right at Ingagane Intersection and robot. At Keyway Moors proceed straight via Railway Station, via Karbochem, turn left or enter N11 Road, turn right at Allen Street, via Arbor Park, Police Station/Newcastle High School, turn left at Kirkland Street, turn right at Voortrekker Street proceed across Terminus Street enter approved Newcastle Taxi Rank. Return with same route to Madadeni Township. OR
	From bester Stop T-disjunction (Iscor PTY LTD), turn off. Turn left at eMatsheni Amhlophe proceed straight via Old KZT Depot, via World of Praise Church, turn right at T-junction, turn left at Robot Beer Wholesale, Enter road between Section 2 East and Section 5 West, turn right proceed on road, via Section 5, Amajuba College, Magistrates Office and Police Station proceed to Ingagane T-Junction, turn right to Ingagane intersection. At Kewway Motors (Matukusa) robot proceed straight via Railway Station Karbochem, turn left enter Road 11 and turn right into Allen Street to Newcastle. Via Arbor Park Town houses, proceed on Allen Street enter Newcastle, turn left at Kirkland Street, turn right at Voortrekker Street proceed across Terminus Street enter approved Newcastle Taxi Rank. Return with same route to Madadeni Township.



Department: Transport **Province of KwaZulu-Natal** 



12.6	ROUTE 5
	From Zenzele Shopping Centre, turn right at Madadeni Hospital, turn left at Thokoza Shopping Centre, turn right at School for Deaf, turn left Clinic No.5, Section5, via Ntobeko L. P. School, turn left or right Amajuba College, via Magistrate Office, via Police Station, Turn right to Ingagane intersection, turn right at the robot crossing Ingagane River, via Matukusa new Township. At keway Motors (Matukusa) robot turn right at intersection between 5 and 2 towards Beer Wholesale, turn left at robot, proceed. Turn left at Clinic 3 Section 3 via KwaSibali tavern, Turn left at Methodist, via Section I, via Amajuba District Office, via Khuzani Shopping Center, left at BP Garage, via Magistrate via Amajuba District, via Ikhwezi Section, turn right at Madadeni Police Station robot, proceed straight turn right into P483 road to Matukusa new settlement (pick and drop) proceed straight, turn at Keway Motors into Asiphephe Road proceed straight enter Albert Wessels drive to Newcastle Textile Industries offload and load all around Textile Industries or return with same route to Madadeni approved taxi Rank. OR Proceed turn left at Clinic 3 Section 3 via KwaSbali Tavern, left at Methodist, via Section 1, via Amajuba District Office, via Khuzani Shopping Center, left at BP Garage via Magistrates Office via Amajuba District via Ikhwezi Section, right at Madadeni Police Station robot, proceed to Newcastle or return with same route to approved Checkers Taxi Rank.
12.7	ROUTE 6
	From Brewery (Sorgum Beer) Town Miles Tavern (KwaMsimango), turn left at Brewery, via Ithala Industrial site at Section 6, turn right across road Moyomuhle Taxi Rank, Turn right at KwaDlamini Corner House between Hospital and Section 6, proceed straight, turn left Zenzele Shopping Center at Section 5, proceed between Section5 and Madadeni Hospital. Turn right at road intersection Short Homes. Via Cripple Centre via Education (Office Circuit Office) road between Section 5 opening veld, via Amajuba Technology Centre, left enter road from old KZT depot, Beer Wholesaler, via Amajuba College, via Magistrate Office proceed straight to Ingagane River, via Matukusa new Township. At Keway Motors (Matukusa) robot proceed straight via Railway Station, Karbochem, turn left enter road N11 and return right at Kirkland Street, turn right at Voortrekker Street, proceed across Terminus enter approved Newcastle Taxi Rank. Return with same route to Madadeni Township.
12.8	ROUTE 7
	From N Section Taxi Rank KwaNyembe, turn right enter P Section enter road from P1 Stop, via Post Box, turn left at Stafford Clinic or right. Turn right enter M Section. Turn right at road intersection via Dedangifunde High School, turn left Muzikayise Junior Primary, turn right enter L Section straight turn left on road between Section 7 and Section 6 to Madadeni Brewery via Virginia Supermarket, via Madadeni Light Industries, via Binda Hardware Moyomuhle Taxi Rank and Community Centre. At robot turn right enter Main Road P483 from Newcastle to Osizweni, Buffalo flats and Utrecht to Newcastle at Ingagane robot cross-over Ingagane River turn left at Keyway Motors robot into Asiphephe Road enter Albert Wessels Road. Via light and textile Industries eMabhodini to Newcastle via Protection Service turn right Allen Street proceed turn left at Kirkland Street, turn right at Voortrekker Street proceed across Terminus Street, enter approved Newcastle Taxi Rank. Return with same route to Madadaeni Township.

	Department: Transport	GAZETTE LGKZNG44-2016- OCT
	Province of KwaZulu-Natal	REGION: ALL
12.9	Route 8 From R-Section Taxi Rank R826 House right, enter road between Shop, straight, via Zenzele Shopping Complex, via Madadeni Hos and via Circuit Office, via Amajuba Technology Centre, turn left en Magistrates Offices and Madadeni Police Service, turn left at Ingag new settlement, at Amatukusa robot, turn right into Asiphephe Roa via Emabhodini Textile and Light Industies. ALTERNATIVE ROUTE From Egesini Section 7 R via Khulakahle Creche, via Mcebowolwa	pital, turn right at intersection, via Cripple Centro nter Section 2, via Amajuba College, via gane intersection robot Road 483, via Matukusa ad, proceed straight enter Albert Wessels Road, azi Primary School, turn right at Mcebowolwazi
	Primary School, turn left at L Post Office Box, turn left at House L5 Zenzele Supermarket, via Madadeni Hospital, turn right at road int Circuit Office, via Amajuba Technology, turn left, enter Section 2 ro Office and SAPS Station, proceed straight, via Ikhwezi Station, tur Wessels Road, via Amabhodini proceed straight, via Protection Se straight, turn left at Kirkland Street, turn right at Voortrekker Street Newcastle Approved Taxi Rank and return with same route to Mac	ersection, via Cripple Centre, via Education oad, via Amajuba College, via Magistrates n right at Asiphephe Road, eneter Albert ervices, turn right, enetr Allen Street, proceed , proceed across Terminal Street, enter
12.10	ROUTE 9	
	LISTER FARM/SIZANANI SCHOOL	
	Gravel Road, via Sizamokuhle Primary, via Family Pack Store, turn River/Buthelezi Shop 1087, Via Hloniphani Rest on the right, enter turn left at Mkhulukhulu Store, turn right at Kusakusa/Something X Ekuphakameni Store, turn left at Lokothwayo Brick Blocks, turn rig Madoda Butchery and Café Enterprise, turn right at Madadeni Bre Light Textile Industries, via Binda Building Material Supply Store, s Centre. At robot turn right enter main road from Newcastle to Osizr robot to the next robot via Keyway Motors, return right to Albert We Karbochem off-ramp, turn left enter N11 about 1 kilometer drive tu into Town (Allen Street) turn left at Kirkland Street, turn right an dri Rank.	r P 1 Section (MTN Arial) Buhlebomshado Shop (M Section, via Eyakho Complex go straight via ght at Ekhamduze Liquor Store L Section, via wery via Virginia Supermarket, via Madadeni straight Moyomuhle Taxi Rank via Community weni Utrecht- straight across Ingagane River essels Drive or straight, via Railway Station rn right into Allen Street, via Arbor Park straight
12.11	ROUTE 10	
	JOBSTOWN / EMASONDEZA ROUTE	
	From Kwadanisa stop Jobgstown, turn right on Road D1335, Via Z Isikhalisezwe S. Primary School, proceed across Theku River, via Madadeni, turn right at Iscor Hostel, via Iscor Hostel (Ingqayi Host Amhlophe, turn right at corner house KwaMdlalose proceed straig approved Taxi Rank off-load and return with same route to Mason	Maskraal proceed straight, enter Section el) proceed straight turn left at eMatsheni ht turn left Shoprite Checkers enter Checkers
	ALTERNAIVE ROUTE	
	From KwaMdlalose corner house proceed straight via Checkers S at road intersection proceed straight via KwaSibali turn left at Meth Taxi Rank via Ekhuzani, via Embongolweni, via BP Garage, via Iki the robot turn left proceed straight enter Magistrate and Welfare O	nodist Church proceed straight via Section 1 hwezi Section, via Madadeni Police Station at

		transport Department: Transport Province of KwaZulu-Natal	GAZETTE LGKZNG44-2016- OCT REGION: ALL
12.12	ROUTE 1	1	
	SIBHASH	A (KILBARCHAN)	
		castle Taxi Rank, turn left into Terminus Street, Tu d turn right at Allen Street. TIVE	rn right at Voortrekker Street, turn left at Kirkland
	Provincial right to Ind same route Street via	lian Village return same route across N11, left into	et, proceed turn right intoN11 Ladysmith Road, turn Kilbarchen Village, turn left at 4th Avenue return en Golf Club return same route turn left, at Buthelezi Township; turn left into Ingagane Club into 3rd
	Street, pro at Hospital P483 Road	turn left at Voortrekker Street, turn right at Kirkland 'N Pay Shopping center via Technikon SA. Turn lef Arbor Park Suburb, turn left enter N11 turn right into rbochem via Karbochem proceed straight via Roy (known as Empongpongweni) return with the same	
		TIVE TO ROUTE 11 to Ballangeigch and return and turn left toVezibuhle	e
2.13	ROUTE 12	2	
	FROM MA	DADENI TO OSIZWENI TOWNSHIP	
	right at BP Church. So KwaMaboy turn left at Proceed si 6 and Mad and section left at the r Empanger Xolani Hig Centre, pro S.A.P.S. So Homes Ho at Depot. Or right at Kw Proceed So	Garage; proceed straight via Imbongolweni Churc ections 1 proceed straight at four way stop on road ya. Via eHashini stop. Via St Hohn Church, turn rig Clinic, and proceed via Madadeni Library, via Beer traight, at Zenzele Shopping Center, turn right and ladeni Hospital, turn left at Amazulu High School, tu on7), via Madoda Shopping Enterprise, turn right at robot enter road to Osizweni and Utrecht via nine n ii, turn left enter Osizweni Township (South), proce h School. Turn right at KwaMashu stop. Turn left at proceed straight, turn right at road intersection via Os itation, turn left proceed straight to Top Tank, turn I	I between riverside houses and Section 3 turn right a ht at Checkers Shopping Center via Clinic Section 3 r Wholesale Deport, via Mazibuye Testing Station. turn left via Madadeni Hospital road between Section urn right at road intersection (road between Section t Madadeni Brewery via Moyomuhle Taxi Rank, turn nile stop, via Blaaubosch area, turn right at eed straight via Qhubimfundo S. P. School and via t Mphazima Restaurant and Hlanganani Shopping sizweni Business are, via Post Office (Osizweni) and left KwaMbhoko (Sand Supply Deport) via Long va Bob Shopping Centre, and Maskophasini, turn lefurn right via KwaMakhanya Shopping Center, turn e Station Osizweni, turn right at T.V. Liquor Store.



# transport

Department: Transport **Province of KwaZulu-Natal** 



**REGION: ALL** 

### 12.14 ROUTE 13

12.14	ROUTE 13
	IMPONDO/BAHLOKAZI From Newcastle approved Taxi Rank, turn right at Terminus street, turn left at Gurtherland Street, turn right at Scotts Street, via Pick'n Pay Shopping Centre, proceed straight via Capricorna Hotel, enter Boundary Street at Lenoxton Township, proceed via Caltex Garage (Petrol), via Richview Civic Hall, via Bab's Scrap yard, via Ncandu Combined School, turn left at Chemsford Road, via Farmers Association Auction Sale, turn right to Road D502 to Ekuseni Youth Development Centre, enter Chempsford Road, proceed straight. At Chempsford Dam, turn right into Road R621 to Bahlokazi High School. Return with the same Road R621 from Haigh School via Chemsford Water Works. Return with the same route from Gijima School R621, turn right at Chelmsford Dam. Return with the same route to Newcastle approved Taxi Rank.
12.15	ROUTE 14
	MADADENI TO NEWCASTLE
	From P1 Section 7(P) proceed straight to Kwamakhulukhulu Supermarket, turn left at the corner proceed straight, turn right Engulubeni or Kusakusa enter M-Section 7, via Eyakho Shopping Complex proceed straight via Ekhamduze Store, turn left at Lokothwayo Brick & Tile Supply, turn right at EkhamduzeLiquor Store enter L Section proceed, straight turn right, at intersection, enter road between Section 7 (L0 and Section 6, turn left proceed straight, via Amazulu High School, turn left at Eyethu Motors Spares. Proceed straight on road between Madadeni Hospital and Section 6, turn left at Zenzele Shopping Centre enter road between Section 5 Madadeni Hospital, proceed straight turn right enter road Section 5 and open veld, via Cripple Centre, via Circuit Office, via Amajuba Technology Centre proceed straight turn left, via Amajuba College, via Magistrates Office, via Madadeni Police Station proceed straight across robot, turn right on P483 road, to Newcastle, via Matukusa new settlement, turn right Keyway robot enter Asiphephe road proceed straight enter Albert Wessels Drive, via Emabhodini proceed straight via Engine Garage, proceed straight across 4 Way stop turn right at robot into Faraday Street, via Kadbro Vehicle Testing enter Hardwick Street, turn or proceed straight, via Vlam Crescent turn right at Hardwick street proceed straight, turn left Kings Hotel enter Harding Street proceed straight, turn left. Allen Street proceed straight, turn left at Kirkland Street, turn right at Voortrekker street proceed straight Terminus enter approved Newcastle Taxi rank. Return same route to P1 Section7.
12.16	ROUTE 15
	FROM NEWCASTLE TAXI RANK AND FROM MADADENI SECTION 6 TO VRYHEID
	From Newcastle Taxi Rank in Newcastle proceed straight across Terminus Street, into Voortkrekker Street, turn left at Kirkland street, turn right at Allan Street (Main Street) proceed straight via Arbor Park Suburbs, turn left enter N11 Road proceed straight, turn right into P483 proceed straight turn left at Cavan robot to (pick up point) Section 6 return the same road to Cavan robot, turn left at Robot, enter P483 road, via Osizweni to Utrecht, turn right at Utrecht road intersection enter R34 road proceed.
12.17	ROUTE 16
	NEWCASTLE TO ESTCOURT
	From Newcastle approved Taxi Rank, turn right at Voortrekker, turn left to Kirkland Street, turn right enter Allen Street, turn right to N11, turn left to Helpmekkar, turn to Peters Road, turn right to Colense Road, turn left to R103, enter Alexandra Road, turn right to Harding street enter approved Estcourt Taxi rank. Return with the same route to Newcastle.
L	1

X		transport Department: Transport Province of KwaZula	u-Natal		GAZETTE LGKZNG44-2016- OCT REGION: ALL
12.18	From New Street, turi	TLE TO LADYSMITH	Rank proceed across Terminu: et, turn right to N11 join Crawo to Newcastle.	s Street enter Voortrekk haw Street, turn left en	ter Street turn left at Kirkland ter Ladysmith approved Taxi
12.19	From New Kirkland S Road throu Street ente	TLE TO PITERMARITZ ccastle approved Taxi ra treet, turn right enter A ugh Industrial, turn righ er Pietermaritzburg app	ZBURG ank proceed across Terminus Ilen Street, turn left to N11, tu It to Colenso Road, turn right t proved Taxi Rank. Return with	n left to Helpmekkar Ro oN3, turn left to Church	oad, turn right to Peters Street, turn left to East
12.20	From New into Kirklar right to Pe to Albert R	TLE TO DURBAN castle approved Taxi r nd Street, turn right ent ters Road, turn right to	ank, proceed across Terminus ter Allen Street proceed straig Colenso Road, turn left to R1 eni Road enter approved Durb e to Newcastle.	nt, turn right to N11, tur 03, turn left to N3, turn	n left to Helpmekkar, turn left to Alice Street, turn left
12.21	From Mad	NI SHOPPING CENTR	ng Centre to all Sections withi	n Madadeni Township.	Pick and drop to and from
12.22	From Taxi Street, pro Aquamarir Victoria Ro	TLE TAXI RANK TO N Rank into Terminus St beced straight turn right ne Drive, turn right into oad proceed straight vi	EWCASTLE TOWNLANDS treet turn left at Voortrekker S t at Drakensburg Drive procee Amethyst Road proceed strai a Amajuba Lodge, Checkers S n with same route to Newcast	d straight, via Monte Vi ght turn right at Drakens Shopping Centre, turn ri	sta, turn left into sburg Drive, turn left into
12.23	From appr at Kirkland Turn right Proceed s KwaGrace	WCASTLE TAXI RAN roved Taxi Rank in Nev d Street, turn right at Al into P483 Road via Os traight at Blood River p	K TO MONDLO vcastle proceed straight acros len Street proceed straight, Vi izweni to Utrecht, turn right at proceed straight across R33 R ceed straight on that Road ent	a Arbor Park Suburb. T Utrecht Road intersecti oad enter P54 Road to	urn left enter N11 Road, ion enter Road R34 Road. Nquthu, turn left at

X		transport Department: Transport Province of KwaZulu-Natal		GAZETTE LGKZNG44-2016- OCT REGION: ALL
12.24	ROUTE 24	ŀ		
	FROM NE	WCASTLE TAXI RANK TO NQUTHU		
	Kirkland S turn right in Proceed s	oves Taxi Rank in Newcastle proceed s treet, turn right at Allen street proceed s nto P483 Road via Osizweni Road to Ut rraight at Blood river crossroad proceed nation, Return same route to Newcastle	traight, via Arbor Park Suburb, turn recht, turn right at Utrecht Road inte across R33 Road enter P54 Road t	left enter N11 Road then rsection enter R34 Road.
12.25	ROUTE 25 FROM NE	5: WCASTLE TO PAULPIETERSBURG		
	left at Kirkl proceed st road proce Stilwater E	castle Taxi Rank, proceed straight acro and Street, turn right at Allen Street pro raight, turn right into P483 via Osizweni ed straight, turn left at Blood River ente P Garage proceed straight enter R33 ro ter Paulpietersburg Taxi Rank. Return s	ceed straight via Arbor Park Suburb to Utrecht, turn right at Utrecht Roa r R33 Road and R34 proceed straig bad to Paulpietersburg turn right at P	, turn left enter N11 Road d intersection enter R34 ht to Vryheid, turn left at
12.26	ROUTE 27	7: WCASTLE TO EMPANGENI		
	From Mad into Voortr Suburb, tu right at Utr proceed st proceed of straight on	adeni Section 6 and Newcastle Taxi Ra ekker Street, turn left at Kirkland Street, rn left into N11 road proceed straight tu echt Road intersection enter R34 road p raight via Stilwater BP Garage on road n R34 road via Vryheid proceed straight R34 enter Empnageni Main Road turn re route to Madadeni Section 6 Newcas	turn right at Allen Street proceed st rn right to P483 road via Blaaubosch proceed straight turn left at Bloodrive to Vryheid, turn right at cross roads via Melmoth, turn left at Enkwalini N right at Boxer Shopping Center enter	raight via Arbor Park n Osizweni to Utrecht, turn er enter R33 road and R34 before entering Vryheid Ndundulu Area proceed
12.27	ROUTE 28 FROM NE	3 WCASTLE TO PONGOLA		
	Street (Ma into R483 Bloodriver before rea intersectio	castle Taxi Rank proceed straight acros in Street) proceed straight via Arbor Pa via Osizweni to Utrecht turn right at Utre Road intersection enter R33 and R34 p ching Vryheid proceed on R34 via Bhek n enter r66 road via Magudu, turn left en e to Newcastle.	rk Suburb turn left enter N11 road, p echt road Intersection enter R34 roa roceed straight via Stilwater BP Gar zulu Township enter R69 road via I	proceed straight turn right d proceed straight turn left at rage turn right at cross road Louwsburg turn left at Road
12.28	ROUTE 29	) FLE TAXI RANK TO DANNHAUSER		
	into Allen S turn left inf	castle Taxi Rank enter Terminus Street Street proceed straight via Arbor Park S o R621 road to Skobarin Settlement pro er approved taxi rank, return with same	uburb, turn right into N11 Road proc oceed straight turn right enter Dannh	ceed straight via Ballengich

		transport Department: Transport Province of KwaZulu-Natal		GAZETTE LGKZNG44-2016- OCT REGION: ALL
12.29		WCASTLE TO FRANKFORT	strekker Street and turn left to 34 Kirkland St	reat and turn laft to 21 Allen
	Street and	turn left to road R34 turn right	to R103 and turn left to R34 enter with back Approved Taxi Rank in Franfort and return	street Frankfort with right
12.30	From New	WCASTLE TO NORMANDIEN	N ninus Street turn left with Sutherland Street n pick and drop returning using same route.	turn right with Scott Street to
12.31	From New turn left to	WCASTLE TO UTRECHT	er Street turn left to 34 Kirkland Street and t echt Road and turn left to Utrecht into Approv	
12.32	From Mad	SERVICE	int within the Province of KZN only. No picki	ng up or setting down of

			transport Department: Transport Province of KwaZulu-Natal			GAZETTE LGKZNG44-2016- OCT REGION: ALL
1)	Арр	olication N	Number: APP0082313	2)	Gazette Number: LG	KZNG44-2016-OCT
3)	ID N	<b>IO</b> . 68080	V MKHIZE 10307080 JOLIVET TAXI OWNERS ASSOCIATION	4)	Applicant Address: P O BOX 27617 UMZINTO 4200	
5)	Existing Licence Holder: MJ MKHIZE ID NO. 5211055297087		6)	Existing Licence Holder Address: 95 NEWYORK HOUSE 79 ST GEORGES STREET, DURBAN KWAZULU-NATAL KWA-ZULU NATAL 4001		
7)		<b>e of appli</b> ANSFER	cation: RENEWAL AND DECEASED	8)	Operating Licence N	lumber: LKNKZN017774
9)	Veh	icle Type	: MINIBUS	10)	1 X 15 (SEATED) + 0	(STANDING)
11)	Reg	jion: SISC	DNKE			
12.1		FROM AP STORE, B ROAD D20 RIGHT IN FREEWAY RIGHT IN STREET,	TO DURBAN: PROVED TAXI RANK IN NYAVINI, PASSING HEKIZIZWE SGHAKAZILE, OGODWENI, MA 0 TO TURN LEFT IN JOLIVET AND TAKE RE TO UMZINTO (DROP ONLY) AND BACK INT 7, AND PROCEED DIRECT INTO M4/ALBER TO WARWICK AVENUE TO RANK 292 C ON RIGHT PARK STREET, RIGHT TO JOIN M4/ REEWAY (N2) AND PROCEED TO NYAVANI	SHAN 12. DF 0 R61 T LUT WAR ALBE	NELA, JABULANE, UM ROP ONLY AND PROC 2. TURN LEFT AT PAF HULI HIGHWAY, LEFT WICK AVENUE AND R RT LUTHULI HIGHWA'	HLOKLANEB, ALONG DIST EED STRAIGHT TURN &K RYNIE INTO N2 INTO SMITH STREET, ETURN. LEFT INTO WEST Y, INTO THE SOUTH
12.2		FROM AP MASHANE (DROP ON AND RETI	TO UMZINTO: PROVED TAXI RANK IN NYAVINI PASSING ELA, JABULANI, UMHLAHLANE ALONG DIS NLY) PROCEED STRAIGHT, TURN RIGHT IN JRN ALONG R612. TURN LEFT INTO JOLIV H FLENCHI, HLONGWA, MNGOMENI, ARD S	T ROA NTO UI ET IN1	D D20 TURN LEFT IN MZINTO AND WAIT FO TO D20 STRAIGHT TO	JOLIVET AND TAKE R612 DR OWN PASSENGERS NYAVINI, PASSING

	transport         Department:         Transport         Province of KwaZulu-Natal	GAZETTE LGKZNG44-2016- OCT REGION: ALL
12.3	ROUTE 0 CONDITIONS:	
	1.PASSENGERS MAY BE PICKED UP AND/OR SET DOWN ONLY AT DESIGNAT TAXI RANK OR TAXI STOP, WHICH SHALL EXCLUDE BUS STOPS.	ED
	2.ON THE IN BOUND TRIP TO DURBAN, NO PASSENGERS MAY BE PICKED UF EN ROUTE FROM ENTERING ROAD R612, UNTIL REACHING THE WARWICK AVENUE RANK NO 292C TAXI RANK.	5
	3.ON THE RETURN TRIP TO JOLIVET, NO PASSENGERS MAY BE SET DOWN UNTIL LEAVING ROAD R612.	
	4.ENTRY OR RANKING ON PRIVATE PROPERTY IS NOT PERMITTED WITHOUT RITTEN PERMISSION OF THE LANDLORD, A COPY OF WHICH MUST BE SUPPLIED TO THE BOARD.	г
	5.WITHOUT HAVING ENTERED INTO AN AGREEMENT WITH OTHER OPERATO ON A COMMON ROUTE, AS CONTEMPLATED BY SECTION 88(2)(B) OF ACT 22 OF 2000, THE PICKING UP OR SETTING DOWN OF PASSENGERS ON SUCH ROUTE IS NOT PERMITTED. A COPY OF SUCH AGREEMENT MUST BE SUPPLIED TO THE BOARD.	
	6.AT RANKS, WHETHER ON – STREET OR OFF – STREET, ONLY THE TAXIS THAT CAN BE ACCOMODATED IN THE DEMARCATED AREA MAY OCCUPY TH RANK, EXCESS VEHICLES MUST HOLD ELSEWHERE AT DESIGNATED HOLDING AREAS.	HE
	7.RANK PERMITS OR LETTERS OF AUTHORITY MUST BE PRODUCED IN RESPECT OF ALL RANKS IN MUNICIPAL AREAS, IN PARTICULAR MAJOR TOWNS AND CITIES SUCH AS DURBAN AND UMZINTO.	
	8.THE ALLOCATION OF ANY ROUTE OR PORTION OF A ROUTE IS SUBJECT TO THE CONDITION THAT IT HAS BEEN APPROVED AND ALLOCATED IN GOOD FAITH AND THAT SUCH ROUTE WILL BE INVALID SHOULD IT TRANSPIRE THAT THE ROUTE OR PORTION THEREOF WILL, OR HAS CAUSED CONFLICT DUE TO IT HAVING BEEN APPROVED BASED ON INCORRECT OR FALSE INFORMATION SUPPLIED TO THE BOARD OR AS A RESULT OF AN ERROR. IN SUCH INSTANCE THE OPERATING LICENCE MUST BE RETURNED TO THE BOARD FOR CORRECTION.	
	9.THE VEHICLE MUST BE COVERED BY MOTOR VEHICLE INSURANCE AS WE AS PERSONAL LIABILITY INSURANCE	LL
12.4	ROUTE 1 IMPUNGA TO DURBAN AND RETURN:	
	FROM APPROVED TAXI RANK IN IMPUNGA INTO AND ALONG R612, DROP ON UMZINTO DROP IN UMZINTO, BACK TO R612 AND TURN LEFT TO JOIN N2 FR INTO M4 / ALBERT LUTHULI HIGHWAY, LEFT INTO SMITH STREET, RIGHT INT RANK 292C ON WARWICK AVENUE, DURBAN AND RETURN WITH PASSENGEI WARWICK AVENUE DURBAN. TURN LEFT TO JOIN WEST STREET AND TURN STREET RIGHT TO JOIN (M4) / ALBERT LUTHULI HIGHWAY INTO N2 FREEWAY AGAIN TO JOIN R612 AND PROCEED TO THE STARTING POINT AT IMPUNGA.	EEWAY AND PROCEED O WARWICK AVENUE TO RS FROM RANK 292C, RIGHT ALONG PARK /, TURN LEFT AND RIGHT

×		transport Department: Transport Province of KwaZulu-Natal	GAZETTE LGKZNG44-2016- OCT REGION: ALL
12.5	FROM AP ALONG R PASSENG STUARTV	TO HIGHFLATS PROVED TAXI RANK IN IMPUNGA,KENTERTON INTO AND 612 TO HIGHFLATS TAXI RANK AND RETURN WITH OWN GERS. (DROP AND PICK UP AT MACKENZIE KNOGHKAR MASHU, ILLE, HLUTANKUNGU, GOXE NKAWINI, JOLIVET, NJANE R, KENTERTON, IMPUNGA.)	
12.6	FROM AP STRAIGH DROPPIN	, TO UMZINTO: PROVED TAXI RANK IN IMPUNGA, KENTERTON INTO AND ALONG R6 T INTO UMZINTO AND RETURN ALONG THE SAME ROUTE WITH PASS G IN KENTERTON, IMPUNGA SJAHILE, NJANE R, JOLIVET, NKAWINI, G JARTVILLE.	SENGERS. START

		<b>transport</b> Department: Transport Province of KwaZulu-Natal		GAZETTE LGKZNG44-2016- OCT REGION: ALL		
4)	Application	Number: ABB0082220	2)	Gazette Number: LGKZNG44-2016-OCT		
1) 3)		Number: APP0082320 //M HLONGWANE	2) 4)	Applicant Address:		
5)	ID NO. 6809		<i>,</i>	P O BOX 10628 MARIANHILL, PINETOWN KWAZULU-NATAL KWA-ZULU NATAL 3601		
5)		ence Holder: NOT APPLICABLE APPLICABLE	6)	Existing Licence Holder Address: NOT APPLICABLE		
7)	Type of app	lication: NEW OPERATING LICENCE	8)	Operating Licence Number: LKNKZN0124672		
9)	Vehicle Typ	e: MINIBUS TAXI	10)	1 X 9-16 (SEATED) + 0 (STANDING)		
11)	Region: DU	RBAN WEST				
12.1						
12.2	<ul> <li>APPROVED ROUTES TSHELIMNYAMA TAXI ASSOCIATION ROUTE 1</li> <li>1. FROM TSHELIMNYAMA TO PINETOWN, VIA EMMAUS "MAWOSI":</li> <li>1.1 Forward Route: From Tshelimnyama Taxi Rank turn left into Abbot Francis Road, then left into Richmond Road (M1). Drive along and then turn left into Alexander Road and left into Albert Road. Right turn into Westmead Road and left into Emmaus Road. Drive along the residential area at Emmaus to a designated pick-up point/ drop-off point and proceed along Emmaus Road, turn right into Westmead Road, then left into Richmond Road becoming Old Main Road (M31). Turn right into Anderson Street and proceed to Anderson Taxi Rank in Pinetown.</li> <li>1.2 Return Route back to the starting point at Tshelimnyama: From Anderson Taxi Rank turn left into Anderson Street and left into Old Main Road (M31) becoming Richmond Road, drive backwards to all drop-off points using the forward route in reverse.</li> </ul>					
12.2		2 1 TSHELIMNYAMA TO WESTMEAD:				
	From Tshelimnyama Taxi Rank drive along as stated in route 1 above. Along Richmond Road M1 turn left into Swanfield Road, left again into Aubrey Road. Left into Gillits Road and then left into Westmead Taxi Stop and return along Gillits Road, turn right into Swanfield Road and right again into Richmond Road (M1). Drive backwards to the starting point using the forward route in reverse.					
12.3		3 I TSHELIMNYAMA TO DURBAN, RANK NO. 1	07:			
	turn into a Botanic C		/e alor	bad then left again into Richmond Road (M1), right ng N3 and turn left into Berea Road North, right into s Road then right into Wills Road and left into		
	Freeway.	n Route: nk 107 along Warwick Avenue and turn left into Proceed along and turn left on an off ramp into ng the same forward route in reverse.				



Department: Transport **Province of KwaZulu-Natal** 



LGKZNG44-2016-OCT

**REGION: ALL** 

12.4 CONDITIONS:

1. NB. ALL PASSENGERS WILL BE PICKED UP AND DROPPED OF IN AREAS DESIGNATED BY ETHEKWINI MUNICIPALITY FOR SUCH PURPOSES.

2. NO PICK UP OF PASSENGERS WILL BE EFFECTED IN AREAS WHICH DO NOT FALL UNDER THE JURISDICTION OF THE ASSOCIATION SAVE PASSENGERS WHO ARE BEING CONVEYED DIRECTLY TO THE STARTING POINT.

3). PASSENGERS MAY BE PICK UP AND SET DOWN ONLY AT DESIGANTED TAXI RANK OR TAXI STOPS, WHICH SHALL EXCLUDE BUS STOPS.

4). ENTRY OR RANKING ON PRIVATE PROPERTY IS NOT PERMITTED WITHOUT THE WRITTEN PERMISSION OF THE LANDLORD, A COPY OF WHICH MUST BE SUPPLIED TO THE BOARD.

5). WITHOUT HAVING ENTERED INTO AN AGREEMENT WITH OTHER OPERATORS ON A COMMON ROUTE, AS CONTEMPLATED BY SECTION 88(2) (B) OF ACT 22 0F 2000, THE PICKING UP OR SETTING OF PASSENGERS ON SUCH ROUTE IS NOT PERMITTED. A COPY OF SUCH AGREMNET MUST BE SUPPLIED TO THE BOARD.

6). AT RANKS, WHETHER ON-STREET OR OFF-STREET, ONLY THE TAXIS THAT CAN BE ACCOMODATED IN THE DEMARCATED AREA MAY OCCUPY THE RANK. EXCESS VEHICLES MUST HOLD ELSEWHERE.

7. RANK PERMITS OR LETTERS OF AUTHORITY MUST BE PRODUCED IN RESPECT OF ALL RANKS IN MUNICIPAL AREAS, IN PARTICULAR MAJOR TOWNS AND CITIES AND IN PARTICULAR INTER-PROVINCIAL DESTINATIONS.

8. THE ALLOCATION OF ANY ROUTE OR PORTION OF A ROUTE IS SUBJECT TO THE CONDITION THAT IT HAS BEEN APPROVED AND ALLOCATED IN GOOD FAITH AND THAT SUCH ROUTE WILL BE INVALID SHOULD IT TRANSPIRE THAT THE ROUTE OR PORTION THEREOF WILL, OR HAS CAUSED CONFLICT DUE TO IT HAVING BEEN APPROVED BASED ON INCORRECT OR FALSE INFORMATION SUPPLIED TO THE BOARD OR AS A RESULT OF AN ERROR. IN SUCH INSTANCE THE OPERATING LICENCE MUST BE RETURNED TO THE BOARD FOR CORRECTION.

9. THE VEHICLE MUST BE COVERED BY MOTOR VEHICLE INSURANCE AS WELL AS PERSONAL LIABILITY INSURANCE

			transport Department: Transport Province of KwaZulu-Natal		GAZETTE LGKZNG44-2016- OCT REGION: ALL	
1)	Δn	nlication N	lumber: APP0082322	2)	Gazette Number: LGKZNG44-2016-OCT	
3)	Ap ID	plicant: MI NO. 68091	M HLONGWANE	4)	Applicant Address: P O BOX 10628 MARIANHILL, PINETOWN KWAZULU-NATAL	
5)			<b>nce Holder:</b> NOT APPLICABLE PPLICABLE	6)	3601 <b>Existing Licence Holder Address:</b> NOT APPLICABLE	
7)	Ту	pe of appli	cation: NEW OPERATING LICENCE	8)	Operating Licence Number: LKNKZN0124671	
9)	Ve	hicle Type	: MINIBUS TAXI	10)	1 X 9-16 (SEATED) + 0 (STANDING)	
11)	Re	gion: DUR	BAN WEST			
12.1						
12.2	<ul> <li>APPROVED ROUTES TSHELIMNYAMA TAXI ASSOCIATION ROUTE 1</li> <li>1. FROM TSHELIMNYAMA TO PINETOWN, VIA EMMAUS "MAWOSI":</li> <li>1.1 Forward Route: From Tshelimnyama Taxi Rank turn left into Abbot Francis Road, then left into Richmond Road (M1). Drive along and then turn left into Alexander Road and left into Albert Road. Right turn into Westmead Road and left into Emmaus Road. Drive along the residential area at Emmaus to a designated pick-up point/ drop-off point and proceed along Emmaus Road, turn right into Westmead Road, then left into Richmond Road becoming Old Main Road (M31). Turn right into Anderson Street and proceed to Anderson Taxi Rank in Pinetown.</li> <li>1.2 Return Route back to the starting point at Tshelimnyama: From Anderson Taxi Rank turn left into Anderson Street and left into Old Main Road (M31) becoming Richmond Road, drive backwards to all drop-off points using the forward route in reverse.</li> </ul>					
12.2		ROUTE 2 2. FROM	TSHELIMNYAMA TO WESTMEAD:			
		From Tshelimnyama Taxi Rank drive along as stated in route 1 above. Along Richmond Road M1 turn left into Swanfield Road, left again into Aubrey Road. Left into Gillits Road and then left into Westmead Taxi Stop and return along Gillits Road, turn right into Swanfield Road and right again into Richmond Road (M1). Drive backwards to the starting point using the forward route in reverse.				
12.3		ROUTE 3 3. FROM	TSHELIMNYAMA TO DURBAN, RANK NO. 1	07:		
	Using the same route in 1 above turn left into Abbot Francis Road then left again into Richmond Road (M1), right turn into an on ramp to N3 Freeway towards Durban, drive along N3 and turn left into Berea Road North, right into Botanic Gardens, left into Berea Road and turn left into Lancers Road then right into Wills Road and left into Warwick Avenue and park in Rank No. 107.					
		Freeway.	107 along Warwick Avenue and turn left into		ongate Road, right joining an on ramp into N3 mond Road (M1) and drive back to the starting	



Department: Transport **Province of KwaZulu-Natal** 



LGKZNG44-2016-OCT

**REGION: ALL** 

12.4 CONDITIONS:

1. NB. ALL PASSENGERS WILL BE PICKED UP AND DROPPED OF IN AREAS DESIGNATED BY ETHEKWINI MUNICIPALITY FOR SUCH PURPOSES.

2. NO PICK UP OF PASSENGERS WILL BE EFFECTED IN AREAS WHICH DO NOT FALL UNDER THE JURISDICTION OF THE ASSOCIATION SAVE PASSENGERS WHO ARE BEING CONVEYED DIRECTLY TO THE STARTING POINT.

3). PASSENGERS MAY BE PICK UP AND SET DOWN ONLY AT DESIGANTED TAXI RANK OR TAXI STOPS, WHICH SHALL EXCLUDE BUS STOPS.

4). ENTRY OR RANKING ON PRIVATE PROPERTY IS NOT PERMITTED WITHOUT THE WRITTEN PERMISSION OF THE LANDLORD, A COPY OF WHICH MUST BE SUPPLIED TO THE BOARD.

5). WITHOUT HAVING ENTERED INTO AN AGREEMENT WITH OTHER OPERATORS ON A COMMON ROUTE, AS CONTEMPLATED BY SECTION 88(2) (B) OF ACT 22 0F 2000, THE PICKING UP OR SETTING OF PASSENGERS ON SUCH ROUTE IS NOT PERMITTED. A COPY OF SUCH AGREMNET MUST BE SUPPLIED TO THE BOARD.

6). AT RANKS, WHETHER ON-STREET OR OFF-STREET, ONLY THE TAXIS THAT CAN BE ACCOMODATED IN THE DEMARCATED AREA MAY OCCUPY THE RANK. EXCESS VEHICLES MUST HOLD ELSEWHERE.

7. RANK PERMITS OR LETTERS OF AUTHORITY MUST BE PRODUCED IN RESPECT OF ALL RANKS IN MUNICIPAL AREAS, IN PARTICULAR MAJOR TOWNS AND CITIES AND IN PARTICULAR INTER-PROVINCIAL DESTINATIONS.

8. THE ALLOCATION OF ANY ROUTE OR PORTION OF A ROUTE IS SUBJECT TO THE CONDITION THAT IT HAS BEEN APPROVED AND ALLOCATED IN GOOD FAITH AND THAT SUCH ROUTE WILL BE INVALID SHOULD IT TRANSPIRE THAT THE ROUTE OR PORTION THEREOF WILL, OR HAS CAUSED CONFLICT DUE TO IT HAVING BEEN APPROVED BASED ON INCORRECT OR FALSE INFORMATION SUPPLIED TO THE BOARD OR AS A RESULT OF AN ERROR. IN SUCH INSTANCE THE OPERATING LICENCE MUST BE RETURNED TO THE BOARD FOR CORRECTION.

9. THE VEHICLE MUST BE COVERED BY MOTOR VEHICLE INSURANCE AS WELL AS PERSONAL LIABILITY INSURANCE

			<b>transport</b> Department: Transport Province of KwaZulu-Natal			GAZETTE LGKZNG44-2016- OCT REGION: ALL
1)	Ар	plication N	Number: APP0082333	2)	Gazette Number: LG	KZNG44-2016-OCT
3)	ID As	NO. 64062	OSIZWENI UTRECHT B.TAXI	4)	Applicant Address: P O BOX 16331 NEWCASTLE KWAZULU-NATAL	
					2940	
5)			ence Holder: NOT APPLICABLE APPLICABLE	6)	Existing Licence Hol NOT APPLICABLE	der Address:
7)	Ту	pe of appli	ication: NEW OPERATING LICENCE	8)	Operating Licence N	umber: LKNKZN0120085
9)	Ve	hicle Type	: MINIBUS	10)	1 X 15 (SEATED) + 0	(STANDING)
11)	Re	gion: AMA	JUBA			
12.1	2.1 Route 5 From Enhlokweni School OA1 Street, turn left into OA23 Street, turn right into OSIZ2 Street, turn left into P296 Street, turn left into MR483, turn right into Albert Wessels Street, right into Hardwick Street, left into Harding Street, right into Allen Street, left into Kirkland Street, turn right into Voortrekker Street to Terminus Street Taxi Rank Newcastle and return					treet, left into Harding
12.2			zana School onto OSIZ5, left into MR483, rig nd Street, right into Voortrekker Street to Terr			
12.3		Hardwick	nezani Store, Johnstone Farm, turn right into Street, left into Harding Street, right into Allen ht into Terminus Street Taxi Rank Newcastle	Street,	left into Kirkland Street	
12.4			alaspan, Enyonini Church along MR483, left ii /oortrekker Street, right into Terminus Street			
12.5	5 Route 17 From Osizweni Taxi Rank OB1 Street, turn left into MR483, right into Albert Wessels Street, right into Hardwick, left into Harding Street, right into Allen Street, left into Kirkland Street, right into Voortrekker Street, right into Terminus Street Taxi Rank Newcastle and return					
12.6		Route 15 From Osiz	weni Top Rank P209 Road to Kwa-Mdakane	Taxi R	ank and return	
12.7		Route 23 From Osiz	weni Township all units to Madadeni Townsh	ip all S	ections and return	
12.8						

		<b>transport</b> Department: Transport Province of KwaZulu-Natal			GAZETTE LGKZNG44-2016- OCT REGION: ALL
1)	Application I	Number: APP0082340	2)	Gazette Number: LG	KZNG44-2016-OCT
3)	ID NO. 52081	E SIKHAKHANE 190291082 UZIMELENI TAXI ASSOCIATION	4)	Applicant Address: P O BOX 901 HOWICK 3291	
5)	Existing Lice ID NO. 51101	ence Holder: SJ SIKHAKHANE 105639084	6)	Existing Licence Hol 1891 MADIKIZELA R( MPOPHOMENI,MERF HOWICK KWA-ZULU NATAL 3290	DAD
7)	<b>Type of appl</b> TRANSFER	ication: RENEWAL AND DECEASED	8)	Operating Licence N LGKZN0403000585	umber:
9)	Vehicle Type	: MINIBUS	10)	1 X 15 (SEATED) + 0	(STANDING)
11)		GUNGUNDLOVU			
	<ol> <li>CONDITIONS/RESTRICTIONS         <ol> <li>Passengers may be picked up and/or set down only at designated Taxi Rank or Taxi Stop, which shall exclud Bus Stops.</li> <li>Entry or ranking on private property is not permitted without permission of the Landlord, a copy of which must be supplied to the Board before issue operating licence.</li> <li>without having entered into an agreement with other operators on a common route, as contemplated by sectid 88 (2) (B) of Act 22 of 2000, the picking up or setting down of passengers on such route is not permitted. A copy of such agreement must be supplied to the Board.</li> <li>At ranks, whether on -street or off-street, only the taxis that can be accommodated in the demarcated area ma occupy the rank, excess vehicles must hold elsewhere at designated holding areas.</li> <li>Rank permits or letters of authority must be produced in respect of all ranks in municipal arrears, in particular major towns and cities.</li> <li>The allocation of any route or portion of a route is subject to the condition that it has been approved and allocated in good faith and that such route will be invalid should it transpire that the route or portion thereof will, has caused conflict due to it having been approved based on incorrect or false information supplied to the Board or as a result of an error. In such instance the operating licence must be returned to the Board for correction.</li> <li>The vehicle must be covered by motor vehicle insurance as well as personal liability insurance.</li> </ol> </li> </ol>				
12.2	<ul> <li>6. HOWICK TO GREYTOWN FORWARD ROUTE: FROM BELL STREET TAXI RANK IN HOWICK OPPOSITE HOWICK FALLS GARAGE TURN LEFT INTO (R103) MAIN STREET TURN RIGHT INTO (P141) KARKLOOF ROAD AND THEN PROCEED ALONG THIS ROAD TILL PASS GARTMORE FARM TURN OFF, THIRSTLEDOWN COUNTRY HOUSE MBONA ESTATE AND THEN TURN RIGHT AT THE INTERSECTION OF (P141) KARKLOOF ROAD AND (R622) THEN PROCEED ALONG (R622) TURN RIGHT INTO (R74) LEADING TO GREYTOWN AND THEN PROCEED INTO DURBAN ROAD AND TURN RIGHT INTO BELL STREET INTO GREYTOWN LEADING TO TAXI RAN IN BEL STREET NEXT TO K.F.C. RETURN ROUTE: FROM BELL STREET TAXI RANK IN GREYTOWN TURN LEFT INTO DURBAN ROAD PROCEED INTO (R74 AND THEN OPERATE AS PER FORWARD ROUTE BACK TO BELL STREET TAXI RANK IN HOWICK. NB: RESTRICTED FROM PICKING UP ON FORWARD ROUTE BETWEEN (R622) AND DURBAN ROAD IN GREYTOWN BUT PASSENGERS TO BE DROPPED OFF ALONG THE ROUTE ONLY TAXI STOPS DESIGNATED BY THE MUNICIPALITY.</li> </ul>				
12.3	Howick to	Nottingham Road			
		nme Street taxi Rank in Howick proceed straigh ain Street and operate as per forward route to N			treet and then turn left into
	Hotel, Ent Lidgetton Store Lion Pallet Link	ute: From Nottingham Road Taxi Rank travel al rance to Village School, D830, Balgowan Train Shops, St Ives Stud entrance to Diggy Wiggly Is River Cemetery, Mandela Manument and the K, Lemac Timbers, Sunfield, Roman Catholic C treet leading to SommeStreet Taxi Rank in Ho	Static Farm S en turr hurch,	on, Swiss and Cheese, Ì Stall, Lions River Sale C I left into (R103) Main S	D18, Granny Mouse Hotel, Cattle Sale Yard, Thokans treet pass Tweedie Store,

X	transport Department: Transport Province of KwaZulu-Natal	GAZETTE LGKZNG44-2016- OCT REGION: ALL
12.4	APPROVED ROUTES UZIMELENI TAXI ASSOCIATION 1. Howick to Mpophomeni From approved Taxi Rank in Howick, Somme Street turn right into Harva and then pass the following locations Sarmcol, Midlands Hospital (Enka proceed into Zeederberg Road, turn right at Traffic lights at merrivale Sh Boston Road and then pass Satan Stores, Tumble Road, Emakanini, N.I Highway, turn right into Tambo Road, turn left into Chris Hani Highway tt Anne Transits Taxi rank, turn right into Mandela Highway then pass Mpo same Road till pass transits Taxi Rank at Anglican Church then proceed Cementary and Ward 8 (Emashingeni). Return Route: From Ward 8 (Emashingeni), Mpophomeni Cementary ar Highway till pass Mpophomeni Taxi Rank and Emhlangeni then turn righ forward route till cross Umngeni Bridge and then turn left into Morling Str Rank then proceed straight cross Harvard Street, Bell Street and then tu Toyota, Mini Market, Roman Catholic Church, Sunfield and then turn left then return along Main Street till turn left into Gush Ave at Mini Market, tt Karkloof Road and proceed left into Main Street and turn right into Morlir Rank.	mbini), Greenfield, Esokeni and then ell Service Station, turn right into R617 P.B. and then turn right into Mandela hen turn left into Mhlongo Road at St. ophomeni taxi Rank proceed along the to Ebumnandini, Mpophomeni and Ebumnandini operate along Mandela it into (R617) Boston Road and then follow reet, turn right into Somme Street Taxi rn left into Main Street pass Halfway t into Greendale Shopping Centre and urn right into Mare Street till turn right into
12.5	<ol> <li>Mpophomeni to Pietermaritzburg forward route From Mpophomeni Taxi Rank proceed into Mandela Highway turn right i proceed till turn right to join (N3) Freeway (East Bound) and then operate in Pietermaritzburg.</li> <li>Return Route: From Masukwane Taxi Rank, turn left into (M70) Church S Bound) and then proceed till Howick and Underberg off ramp, at the stop and then operate as per forward route back to Mpophomeni. Conditions: Restricted from picking up on forward route between Chatterton Road a along Boshoff Street, only pick up Mpophomeni and intended passenger Taxi Rank free of charge, but passengers to be dropped off along the rou the Municipality.</li> </ol>	e as per route (2) to Masukwane taxi rank Street, turn left to join (N3) Freeway (West o sign, turn left into (R617) Boston Road nd Church Street, but at Selgro Centre rs only and convey them to Masukwane
12.6	3. Howick to Hilton College forward route From Somme Street Taxi Rank in Howick turn right into Harvard Street, i then operate as route (2) till Cedara Interchange and turn into (R103) old Hilton Avenue pass Hilton Centre and proceed till Hilton College main Er Return Route: From Hilton College (Main Entrance) proceed along (M80 Old Howick Road and turn left to join (N3) Freeway (West Bound) and th ramp at the stop sign turn right into Zeerderberg Road and then operate Bridge and turn left into Morling Street, turn right into Somme Street Tax route of (1.1) to the affected areas. NB: No restriction from picking up or setting down on forward and return	d Howick Road and turn left into (M80) htrance. ) Hilton Avenue till turn right into (R103) he proceed till Howick AND Underberg off as per forward route till cross Umngeni i Rank and then operate as per return

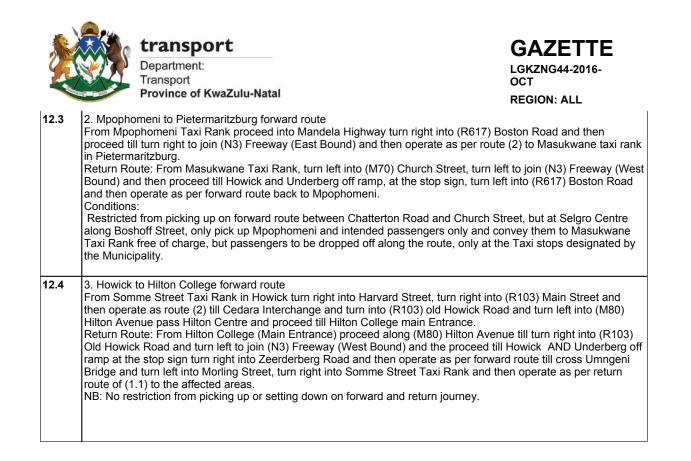
		5	transport Department: Transport Province of KwaZulu-Natal			GAZETTE LGKZNG44-2016- OCT REGION: ALL
1)	Applicati	on l	Number: APP0082341	2)	Gazette Number: LG	KZNG44-2016-OCT
ļ ,	ID NO. 52	121	CELE 0728819965 05397083 PIESANG RIVER TRANSPORT SERVICES	4)	Applicant Address: C 57 INANDA NEWTOWN DURBAN KWAZULU NATAL KWA-ZULU NATAL 4310	l
			ence Holder: NOT APPLICABLE APPLICABLE	6)	Existing Licence Hol NOT APPLICABLE	lder Address:
7)	Type of a	ppli	ication: NEW OPERATING LICENCE	8)	Operating Licence N	umber: LKNKZN0123224
1		•••	: MINIBUS	10)	1 X 15 (SEATED) + 0	(STANDING)
11)	Region: (	jRE	ATER NORTH			
12.2	<ul> <li>From Approved Rank on M27 (previously Road 96) at Caltex Garage, M27 to an on-ramp M4 South, left M4 South Umhlanga Rocks Drive, Lighthouse Road, left Tannager Way, Lagoon Drive, Lighthouse Road on-ramp M4 South to Durban, right Ordinance Road, becoming Leopold Street, right Warwick Avenue, right Alice Street, right Grey Street, Prince Edward Street Taxi Rank and return, left Field Street, right OF Fort Road, left M4, hence along the same way in the reverse direction.</li> <li>2. WATERLOO TO DURBAN         <ul> <li>a) From an approved Rank in Crocodile Road, Bat Road, Woodpecker Road, Stifanot Road 20214, Python Road Woodpecker Road to Road M27, M24 off ramp south along M4, into Stanger Street, right into Ordinance Road, into Leopold Street, right into Alice Street, right into Grey Street, left into Prince Edward Street Taxi rank.</li> </ul> </li> </ul>					oold Street, right Warwick rn, left Field Street, right Old Road 20214, Python Road, ght into Ordinance Road, d Street Taxi rank.
	<ul> <li>b) From approved taxi rank Mdeni Road, Crocodile Road to Road 20250, Lovisa Road, Road 20214, Stifanot Road, Road 20114, Lilly Road 20113; Lemon Road 2028, Crocodile Road, Plum Street 20108, on M27 to M4 off - ramp South along M4 to -</li> <li>First Alternative Umhlanga Rocks off-ramp, left Umhlanga Rocks Drive, becoming Lighthouse Road, Tannager Way, Lagoon Drive, Lighthouse Road M4 South.</li> <li>Second Alternative M4 off-ramp to La Lucia Mall, left into Link Road, left Armstrong Avenue, and turn around at the Taxi Rank on Armstrong Avenue, right Link Road, right Rodge Road to M4 on-ramp along M4 into Stanger Street, right Ordinance Road, into Leopold Street, right into Warwick Avenue, right Alice Street, right Grey Street, left into Prince Alfred Street Taxi Rank</li> <li>Return Route:</li> <li>From Prince Edward Street, left into Field Street, right into Old Fort Road, left into Stanger Street into M4 and proceed along the alternatives set out above in reverse.</li> </ul>					

X		transport Department: Transport Province of KwaZulu-Nata	I	GAZETTE LGKZNG44-2016- OCT REGION: ALL
12.3	3. WATER	RLOO TO VERULAM		
			pcodile Road, Bat Road, Woodpecker R M27 to the taxi rank in Ireland Street ar	
		Road, Plum Street 20108, on	Road, Crocodile Road, to Road 20250, M27 along M27 to the taxi rank in Irela	
		of the routes as set out in par	agraphs (a) and (b) along M27, to Lotus Taxi Rank and returnalong the same roo	
	Second Al Ireland Ta		ge, Waterloo MPA Waybridge, M27 to \	Naterloo.
12.4	(a)From a Road, Wo	odpecker Road to M27 to M4	codile Road, Bat Road, Woodpecker Ro on ramp South to R79 Ottawa R102 to i Rank and return along the same route	Phoenix Highway, proceed along
	Road 201	14, Lilly Road 20113, Lemon	oad, Crocodile Road, to Road 2026, Lov Road 2028, Crocodile Road, Plum Stree , proceed along Phoenix P1929 taxi ran	et on M27 to M4 on ramp South to
12.5	From Ran		N ) left into Ithendele Drive into Nyala Roa Rank and return along the same route.	
12.6	From Ran Umngeni I		ft Dalmeny Road, left Ntuzuma Access s Way Taxi Rank, right into Field Stree	
	right along	N2 to N2 off ramp with Inanc	ft Dalmeny Road, left Ntuzuma Access la Road, left M21 Inanda Road through eopold Street Warwick Avenue to Cent	Springfield Park, right North Coast
	(NO PICK	ING UP OF PASSENGERS A	LONG UMNGENI ROAD)	
	right N2 al	ong N2 to its off rampwith M2 liers Way Taxi Rank, right into	oft Dalmeny Road left Ntuzuma Access 1 and Umngeni left M19, into Umngeni 5 Field Street, left into Leopold Street, V	M19 Connaught Bridge, Umngeni
	(NO PICK	ING UP OF PASSENGERS A	LONG UMNGENI ROAD).	

	bepartment: Transport Province of KwaZulu-Natal		GAZETTE LGKZNG44-2016- OCT REGION: ALL		
1)	Application Number: APP0082342	2)	Gazette Number: LGKZNG44-2016-OCT		
3)	Applicant: LN SOKHELA ID NO. 7703100431081 Association: UZIMELENI TAXI ASSOCIATION	4)	Applicant Address: P O BOX 186 KARKLOOF HOWICK 3290		
5)	Existing Licence Holder: LP SOKHELA ID NO. 7407260533088	6)	Existing Licence Holder Address: PO BOX 186 HOWICK KWAZULU NATAL		
			3290		
7)	Type of application: NORMAL TRANSFER	8)	Operating Licence Number: LGKZN0403001296		
9)	Vehicle Type: MINIBUS	10)	1 X 9 (SEATED) + 0 (STANDING)		
11)	Region: UMGUNGUNDLOVU				
	<ol> <li>CONDITIONS/RESTRICTIONS         <ol> <li>Passengers may be picked up and/or set down only at designated Taxi Rank or Taxi Stop, which shall exclude Bus Stops.</li> <li>Entry or ranking on private property is not permitted without permission of the Landlord, a copy of which must be supplied to the Board before issue operating licence.</li> <li>without having entered into an agreement with other operators on a common route, as contemplated by sectio 88 (2) (B) of Act 22 of 2000, the picking up or setting down of passengers on such route is not permitted. A copy of such agreement must be supplied to the Board.</li> <li>At ranks, whether on -street or off-street, only the taxis that can be accommodated in the demarcated area ma occupy the rank, excess vehicles must hold elsewhere at designated holding areas.</li> <li>Rank permits or letters of authority must be produced in respect of all ranks in municipal arrears, in particular major towns and cities.</li> <li>The allocation of any route or portion of a route is subject to the condition that it has been approved and allocated in good faith and that such route will be invalid should it transpire that the route or portion thereof will, or has caused conflict due to it having been approved based on incorrect or false information supplied to the Board or as a result of an error. In such instance the operating licence must be returned to the Board for correction.</li> <li>The vehicle must be covered by motor vehicle insurance as well as personal liability insurance.</li> </ol> </li> </ol>				
12.2	Howick to Karkloof				
	as per forward route back to Karkloof. Return route: From Karkloof Reserve West (Guy	Farm) operate	n right into (P141) Karkloof Road and then operate e along (D185) till turn left into (P145) and turn right		
	into (P141) Karkloof Road proceed till turn left into Howick Falls Garrage.	o (R103) Mair	n Street and turn right into Bell Taxi Rank opposite		
	Alternative Route From Bell Street Taxi Rank turr route back to Karkloof Reserve West (Guy Farm)		03) Main Street and then operate as per forward		
	Return route: From Karkloof Reserve West (Guy Road turn left into (R103) Main Street and then o	perate as per			
12.3	Dargle Branch 7. Howick to Dargle Old Police St	ation:			
	From Somme Street Taxi Rank proceed straight of operate as per forward route back to Dargle Old F				
	Lions River Cementery, Mandela Manument and	lgades farm, t into (R103) turn left into (			

		<b>transport</b> Department: Transport Province of KwaZulu-Natal	GAZETTE LGKZNG44-2016- OCT REGION: ALL
12.4	Howick to	Nottingham Road	
		nme Street taxi Rank in Howick proceed straight cross ain Street and operate as per forward route to Notting	
	Hotel, Entr Lidgetton Store Lion Pallet Link	Ite: From Nottingham Road Taxi Rank travel along (F rance to Village School, D830, Balgowan Train Static Shops, St Ives Stud entrance to Diggy Wiggly Farm S s River Cemetery, Mandela Manument and then turn c, Lemac Timbers, Sunfield, Roman Catholic Church, treet leading to SommeStreet Taxi Rank in Howick.	on, Swiss and Cheese, D18, Granny Mouse Hotel, Stall, Lions River Sale Cattle Sale Yard, Thokans I left into (R103) Main Street pass Tweedie Store,
12.5	From Bell West Bp S Return rou Green Far Post Store D369, D28 Bell Street NB: No res	to Mount West Street Taxi Rank, turn left into (R103) Main Street a Service Station. Ite: From Mount West Bp Service Station proceed alorm, Arlington Sawmill, and then proceed into (P165) ( e, Curry's Post Lodge, Mulberry Hill Guest House, fair 77 and then turn left into (R103) main Street proceed t leading to Bell Street Taxi Rank opposite Howick Fa striction from picking up and setting down on forward d off along the route only at Taxi stops designated by	ong (P165) and then pass the following Locations: Curry Post Road pass Balgowan turn off Curry's r Field turn off, Old Halliwel Hotel, Groundcover, till turn right into Somme Street and turn left into alls Garage. and return journey, but passengers to be picked

		<b>transport</b> Department: Transport Province of KwaZulu-Natal		GAZETTE LGKZNG44-2016- OCT REGION: ALL	
1)	Application I	Number: APP0082349	2)	Gazette Number: LGKZNG44-2016-OCT	
3)	ID NO. 52081	E SIKHAKHANE 90291082 UZIMELENI TAXI ASSOCIATION	4)	Applicant Address: P O BOX 901 HOWICK 3291	
5)	Existing Lice ID NO. 51101	ence Holder: SJ SIKHAKHANE 05639084	6)	Existing Licence Holder Address: 1891 MADIKIZELA ROAD MPOPHOMENI,MERRIVALE HOWICK KWA-ZULU NATAL 3290	
7)	Type of appl TRANSFER	ication: RENEWAL AND DECEASED	8)	Operating Licence Number: LGKZN0403000645	
9)	Vehicle Type	: MINIBUS	10)	1 X 15 (SEATED) + 0 (STANDING)	
11) 12.1		GUNGUNDLOVU			
	<ol> <li>Passengers may be picked up and/or set down only at designated Taxi Rank or Taxi Stop, which shall exclude Bus Stops.</li> <li>Entry or ranking on private property is not permitted without permission of the Landlord, a copy of which must be supplied to the Board before issue operating licence.</li> <li>without having entered into an agreement with other operators on a common route, as contemplated by section 88 (2) (B) of Act 22 of 2000, the picking up or setting down of passengers on such route is not permitted. A copy of such agreement must be supplied to the Board.</li> <li>At ranks, whether on -street or off-street, only the taxis that can be accommodated in the demarcated area may occupy the rank, excess vehicles must hold elsewhere at designated holding areas.</li> <li>Rank permits or letters of authority must be produced in respect of all ranks in municipal arrears, in particular major towns and cities.</li> <li>The allocation of any route or portion of a route is subject to the condition that it has been approved and allocated in good faith and that such route will be invalid should it transpire that the route or portion thereof will, or has caused conflict due to it having been approved based on incorrect or false information supplied to the Board or as a result of an error. In such instance the operating licence must be returned to the Board for correction.</li> <li>The vehicle must be covered by motor vehicle insurance as well as personal liability insurance.</li> </ol>				
12.2	<ul> <li>APPROVED ROUTES         UZIMELENI TAXI ASSOCIATION             1. Howick to Mpophomeni             From approved Taxi Rank in Howick, Somme Street turn right into Harvard Street, turn right into R103 Main Street             and then pass the following locations Sarmcol, Midlands Hospital (Enkambini), Greenfield, Esokeni and then             proceed into Zeederberg Road, turn right at Traffic lights at merrivale Shell Service Station, turn right into R617             Boston Road and then pass Satan Stores, Tumble Road, Emakanini, N.P.B. and then turn right into Mandela             Highway, turn right into Tambo Road, turn left into Chris Hani Highway then turn left into Mhlongo Road at St.             Anne Transits Taxi rank, turn right into Mandela Highway then pass Mpophomeni taxi Rank proceed along the             same Road till pass transits Taxi Rank at Anglican Church then proceed to Ebumnandini, Mpophomeni             Cementary and Ward 8 (Emashingeni).            Return Route: From Ward 8 (Emashingeni), Mpophomeni Cementary and Ebumnandini operate along Mandela             Highway till pass Mpophomeni Taxi Rank and Emhlangeni then turn right into Somme Street Taxi             Rank then proceed straight cross Harvard Street, Bell Street and then turn left into Main Street pass Halfway             Toyota, Mini Market, Roman Catholic Church, Sunfield and then turn left into Greendale Shopping Centre and             then return along Main Street till turn left into Gush Ave at Mini Market, turn right into Mare Street till turn right into             Karkloof Road and proceed left into Main Street and turn right into Morling Street and turn into Somme Street Taxi             Rank.     </li> </ul>				



			transport Department: Transport Province of KwaZulu-Natal			GAZETTE LGKZNG44-2016- OCT REGION: ALL
1)	Ар	plication N	lumber: APP0082350	2)	Gazette Number: LG	KZNG44-2016-OCT
3)	ID I	<b>NO</b> . 52121	CELE 0728819965 05397083 PIESANG RIVER TRANSPORT SERVICES	4)	Applicant Address: C 57 INANDA NEWTOWN DURBAN KWAZULU NATAL	I
					4310	
5)			nce Holder: NOT APPLICABLE APPLICABLE	6)	Existing Licence Hol NOT APPLICABLE	lder Address:
7)	Туј	pe of appli	cation: NEW OPERATING LICENCE	8)	Operating Licence N	umber: LKNKZN0123222
9)	Ve	hicle Type	: MINIBUS	10)	1 X 15 (SEATED) + 0	(STANDING)
11)	Re	gion: GRE	ATER NORTH			
12.1		1. UMDLC	DTI TO DURBAN			
		on-ramp N Lighthouse Avenue, rig Fort Road,	roved Rank on M27 (previously Road 96) at Ca 14 South, left M4 South Umhlanga Rocks Drive e Road on-ramp M4 South to Durban, right Orc ght Alice Street, right Grey Street, Prince Edwa , left M4, hence along the same way in the rev	e, Ligh dinanc ard Str	thouse Road, left Tanna e Road, becoming Leop eet Taxi Rank and retu	oold Street, right Warwick
12.2		2. WATER	LOO TO DURBAN			
	<ul> <li>a) From an approved Rank in Crocodile Road, Bat Road, Woodpecker Road, Stifanot Road 20214, Python Road Woodpecker Road to Road M27, M24 off ramp south along M4, into Stanger Street, right into Ordinance Road, into Leopold Street, right into Alice Street, right into Grey Street, left into Prince Edward Street Taxi rank.</li> <li>b) From approved taxi rank Mdeni Road, Crocodile Road to Road 20250, Lovisa Road, Road 20214, Stifanot Road, Road 20114, Lilly Road 20113; Lemon Road 2028, Crocodile Road, Plum Street 20108, on M27 to M4 off ramp South along M4 to -</li> </ul>					ght into Ordinance Road, d Street Taxi rank. d, Road 20214, Stifanot
	First Alternative Umhlanga Rocks off-ramp, left Umhlanga Rocks Drive, becoming Lighthouse Road, Tannager Way, Lagoon Drive, Lighthouse Road M4 South.					annager Way, Lagoon
	Second Alternative M4 off-ramp to La Lucia Mall, left into Link Road, left Armstrong Avenue, and turn around at the Taxi Rank on Armstrong Avenue, right Link Road, right Rodge Road to M4 on-ramp along M4 into Stanger Street, right Ordinance Road, into Leopold Street, right into Warwick Avenue, right Alice Street, right Grey Street, left into Prince Alfred Street Taxi Rank Return Route:					
	From Prince Edward Street, left into Field Street, right into Old Fort Road, left into Stanger Street into M4 and proceed along the alternatives set out above in reverse.					

×		transport Department: Transport Province of KwaZulu-Natal	GAZETTE LGKZNG44-2016- OCT REGION: ALL
12.3	3. WATER	RLOO TO VERULAM	
		an approved Taxi Rank in Crocodile Road, Bat Road, Woodpecker Road, odpecker Road to M27 along M27 to the taxi rank in Ireland Street and ret	
		Approved taxi rank in Mdeni Road, Crocodile Road, to Road 20250, Road Road, Plum Street 20108, on M27 along M27 to the taxi rank in Ireland Str e.	
		native of the routes as set out in paragraphs (a) and (b) along M27, to Lotus Roa ss Street, into Ireland Street Taxi Rank and returnalong the same route.	d, Temple Valley, Garland
	Second Al Ireland Ta	ternative xi Rank proceed to South Ridge, Waterloo MPA Waybridge, M27 to Water	loo.
12.4	(a)From a Road, Wo	RLOO TO PHOENIX PLAZA n approved Taxi Rank in Crocodile Road, Bat Road, Woodpecker Road, S odpecker Road to M27 to M4 on ramp South to R79 Ottawa R102 to Phoe lighway to Phoenix Plaza Taxi Rank and return along the same route.	tifanat Road 20214, Python nix Highway, proceed along
	Road 201	pproved taxi rank in Mdeni Road, Crocodile Road, to Road 2026, Lovisa R 14, Lilly Road 20113, Lemon Road 2028, Crocodile Road, Plum Street on wa R102 to Phoenix Highway, proceed along Phoenix P1929 taxi rank and	M27 to M4 on ramp South to
12.5	From Ran	IG TO KWAMASHU STATION k on Road 108466 (new road) left into Ithendele Drive into Nyala Road, lef toad, right Malandela Road to Rank and return along the same route.	t into Sibisi Road, right
12.6	From Ran Umngeni I	NG TO DURBAN k Road 108466 (new road) left Dalmeny Road, left Ntuzuma Access Road Road, Soldiers Way to Soldiers Way Taxi Rank, right into Field Street, left <sup>,</sup> Road Rank.	
	right along	k Road 108466 (new road), left Dalmeny Road, left Ntuzuma Access Road J N2 to N2 off ramp with Inanda Road, left M21 Inanda Road through Sprin oming Umngeni Road, right Leopold Street Warwick Avenue to Centenary	gfield Park, right North Coast
	(NO PICK	ING UP OF PASSENGERS ALONG UMNGENI ROAD)	
	right N2 al	k Road 108466 (new road), left Dalmeny Road left Ntuzuma Access Road ong N2 to its off rampwith M21 and Umngeni left M19, into Umngeni M19 liers Way Taxi Rank, right into Field Street, left into Leopold Street, Warwig	Connaught Bridge, Umngeni
	(NO PICK	ING UP OF PASSENGERS ALONG UMNGENI ROAD).	

		transport Department: Transport Province of KwaZulu-Natal		GAZETTE LGKZNG44-2016- OCT REGION: ALL
1)	Application N	lumber: APP0082353	2)	Gazette Number: LGKZNG44-2016-OCT
3)	Applicant: L	TSHOBENI	4)	Applicant Address: PO BOX 3914 SUNDUMBILI 4491
5)	Existing Lice ID NO. 610400	nce Holder: SIBIYA BT 60544081	6)	Existing Licence Holder Address: P O BOX 4493 SUNDUMBILI 4490
7)	Type of appli	cation: NORMAL TRANSFER	8)	Operating Licence Number: LGKZN0903000131
9)	Vehicle Type:	MINIBUS	10)	1 X 12 (SEATED) + 0 (STANDING)
11)	1) Region: ILEMBE			
	<ul> <li>EXISTING AUTHORITY IN THE CURRENT ROUTE NETWORK ROUTE 10 UNIVERSITY PARK TO REKENS/ ISITHEBE, SUNDUMBILI TO ISITHEBE INDUSTRIAL AREA. From Mandini Taxi Rank drive along as detailed in route 2 above then at Isithebe turn left into Blue Street then gr along Green Street then drive along all the main streets such as Yellow Street, Brown Street, Orange Street and Red Street. REVERSE ROUTE. From agreed upon pick-up points in Isithebe Industrial Area drive along all main streets back to the starting point using the same forward route.</li> </ul>			
12.2	<ul> <li>ROUTE: 5 Mandini Taxi Rank to Nongoma Taxi Rank. From Mandini Taxi Rank use the outwards routes as stated in route 2 above then along R66 Becoming King Dinizulu Highway in Ulundi which changes back to R66 after passing Ulundi, Then in Nongoma still along the same route turn left into Nongoma Taxi Rank. Reverse Route. From Nongoma Taxi Rank turn right into R66 then proceed straight to the starting point using the same forward route.</li> </ul>			k to R66 after passing Ulundi, oma Taxi Rank.
12.3	<ul> <li><b>3</b> ROUTE: 7 Mandini Taxi Rank to Empangeni Taxi Rank. From Mandini Taxi Rank either drive along Road No.P459 then join Road No.258 towards R102 northwards or drive along Road No.P459 becoming White Street at Isithebe and proceed along as detailed above in route 2 towards R102,at Empangeni R102 becomes Grantham Highway then turn right towards Fourth Avenue Circle then left and drive along Tanner Road then right into a drive-way which leads to Empangeni Taxi Rank A and finally left into a Long Distance Taxi Rank. Reverse Route. From Empangeni Taxi Rank join Tanner Road then turn left and drive into Fourth Avenue Circle and proceed along R102, use the same forward route to drive back to the starting point.</li> </ul>			
12.4				

	transport         Department:         Transport         Province of KwaZulu-Natal	GAZETTE LGKZNG44-2016- OCT REGION: ALL
12.5	APPROVED ROUTES MANDINI, SUNDUMBILI & TUGELA TAXI OWNERS ASSOCIATION EXISTING AUTHORITY IN THE CURRENT ROUTE NETWORK ROUTE: 1 Mandini Taxi Rank to Durban. From Mandini Taxi Rank proceed along an outward road from the rank t along then turn left into Road No.258 then proceed onto an on ramp to F Stanger turn left into Blythedale Beach drive along R74 and then join in Freeway and turn left at Umhlanga into M41 left into M4, then proceed t right into M17W Argyle Road then left into R102 Umgeni Road. Proceet then left Market Road and then join Williams Road. Turn right into Smith Right into Alice Street and then left into Albert Street and park on the rig Alternative Route: From Mandini Taxi Rank proceed as stated above in route 1.Along Road along and at E.B. Cloete Junction turn left into N3 towards East then join then right into Market Road proceed along and drop off passengers at B Road and turn right into Smit Street and proceed as stated above to the Reverse Route: From Teacher's Centre Taxi Rank either right into Umgeni Road turn rig Road then proceed straight into N3 Freeway and drive backwards using or drive along Umgeni Road then proceed as stated in the forward route	R102, turn left southwards along R102.At to N2 Freeway. Proceed along N2 owards the city centre along M4 and turn d along and turn right into Leopold Street o Street then right into Warwick Avenue. the into the Teacher's Centre Taxi Rank. d No.258 turn right into N2 Freeway drive n Old Dutch Road becoming Alice Street Berea Station then proceed along Williams final destination.
12.6	EXISTING AUTHORITY IN THE CURRENT ROUTE NETWORK ROUTE: 3 Mandini Taxi Rank to Melmoth Taxi Rank. From Mandini Taxi Rank use the outward routes as stated in route 2 ab becoming Piet Retief Street turn right into Victoria Street and then turn le Reverse Route. From Melmoth Taxi Rank turn right into Victoria Street and left into Piet backwards to the starting point using the same forward route.	eft into Melmoth Taxi Rank.
12.7	ROUTE: 4 Mandini Taxi Rank to Ulundi Taxi Rank. From Mandini Taxi Rank use the outward routes as stated in route 2 ab which changes into King Dinizulu Highway in Ulundi turn right into Princ Taxi Rank. Reverse Route. From Ulundi Taxi Rank turn right into Princess Magogo Street then left i Highway becoming R66 then drive backwards along the same forward r	ess Magogo Štreet then left into Ulundi nto King Dinizulu
12.8	ROUTE: 2 Mandini Taxi Rank to Eshowe Taxi Rank: From Mandini Taxi Rank turn left into Road No.P459 becoming White S Also changes into Road No.P265, proceed along and turn left and join F Proceed along R66, turn left into Road No.P323 becoming John Ross H Osborne Road and into a road which leads to Eshowe Taxi Rank. Alternative Route: From Mandini Taxi Rank turn right into Road No.459 turn left into Road Straight and turn left into R102 then drive along as stated above to the f Alternatively: Drive along Road No.258 and turn left into N2 Free Way then left into R And proceed along R66 then left turn into Kangela Road and left turn in Buthelezi Drive and left into Osborne Road then right into a road which I Taxi Rank. Reverse Route: From Eshowe Taxi Rank turn left into Main Road then right into John Ross F right into Mangosuthu Buthelezi Drive and right into Kangela Road then the same forward route.	<ul> <li>R102.Turn left and</li> <li>lighway then right into</li> <li>No. 258 proceed</li> <li>inal destination.</li> <li>66 Eshowe direction to Mangosuthu leads to Eshowe</li> <li>Doss Highway becoming Road No.P323 and Highway proceed into Osborne Road, then</li> </ul>

×		transport Department: Transport Province of KwaZulu-Nata		GAZETTE LGKZNG44-2016- OCT REGION: ALL
12.9	ROUTE: 6 Mandini Ta From Man and procee No.P237/ I Inkosi Mtu Reverse R From Mtut	axi Rank to Mtubatuba Taxi R dini Taxi Rank use the outwar ed along N2 Free Way. Drive R618 proceed along then turn ubatuba Road then proceed si coute.	ank. d routes mentioned in route 2 above along N2 and after passing KwaMsa left into Riverview Road and then rig raight to the taxi rank. Inkosi Mtubatuba Road the turn left i	ine Township turn right into Road ght into Inyathi Road right again into
12.10			Taxi Rank, turn right from Mandini rc Rank drop off and pick up at the rank	obot, turn left into R102 (N2), turn right , back to Mandini using the same
12.11	Mandini Ta From Man	AUTHORITY IN THE CURR axi Rank to Mkuze Taxi Rank. dini Taxi Rank make use of o		8 & 9 above, then along R102

2		transport Department: Transport Province of KwaZulu-Natal		GAZETTE LGKZNG44-2016- OCT REGION: ALL	
1)	Application N	Jumber: APP0082358	2)	Gazette Number: LGKZNG44-2016-OCT	
3)	Applicant: SH ID NO. 72012 Association: ASSOCIATIO	85477086 ZAMUKUKHANYA TAXI OWNERS	4)	Applicant Address: PO BOX 12561 MURCHISTON KWAZULU-NATAL	
				4250	
5)	Existing Lice ID NO. NOT A	nce Holder: NOT APPLICABLE APPLICABLE	6)	Existing Licence Holder Address: NOT APPLICABLE	
7)	Type of appli	cation: NEW OPERATING LICENCE	8)	Operating Licence Number: LKNKZN0129887	
9)	Vehicle Type	: MINIBUS	10)	1 X 15 (SEATED) + 0 (STANDING)	
11)	Region: UGU	-OGWINI			
12.1	ROUTE 1 Port Shepstone to Mbotshe From Port Shepstone approved Taxi Rank into Ryder Street turn right into Port Shepstone Old main Road CR 107 and proceed to Mbotshe area. Off load and return along forward route in reverse.				
12.2         ROUTE 2 Port Shepstone to Mganka From Port Shepstone approved Taxi Rank into Ryder Street Port Shepstone Old Main Road CR 107 proceed along R107 and pass Bhobhoyi turn left into D1 to Mganka. Off load, load and return along forward route in reverse.		nd pass Bhobhoyi turn left into D1014 and proceed			

			<b>transport</b> Department: Transport Province of KwaZulu-Natal			GAZETTE LGKZNG44-2016- OCT REGION: ALL
1)	Ар	plication N	Number: APP0082361	2)	Gazette Number: LG	KZNG44-2016-OCT
3)	ID I			4)	Applicant Address: P O BOX 1024 DANNHAUSER KWAZULU-NATAL 3080	
5)			nce Holder: NOT APPLICABLE APPLICABLE	6)	Existing Licence Hol NOT APPLICABLE	lder Address:
7)	Ту	pe of appli	ication: NEW OPERATING LICENCE	8)	Operating Licence N	umber: 1252774
9)	Ve	hicle Type	: MINIBUS	10)	1 X 13 (SEATED) + 0	(STANDING)
11)	Re	gion: AMA	JUBA			
12.1	1 ROUTE 1MDAKANE TO NEWCASTLEFrom Mdakane Taxi Rank join Road P272, Annadale Mine, Rooi Point Farm, Sharpstone Lake, Kalvlakte, Mbabane, Emoyeni, ntendeka, Haalboom, join P296 Nine Miles join P283, Cavan Farm, KwaMathukuza join N11 via Emmasotsheni enter Allen St, turn left Kirkland Street, turn right Voortrekker St, turn left Terminus St enter approved Newcastle Taxi Rank and return. Restriction ? no restriction to and from. Offloading and loading at all points.					96 Nine Miles join P283, and Street, turn right
12.2	ROUTE 2MDAKANE TO NEWCASTLEFrom Mdakane approved Taxi Rank join P38 Road pick and drop Kilkeel, Mfundweni, Faibreeze join P296 Jokis, Springbok, Naas Farm, Kwaramlan, Mafahlawane, Ubuhlebomzinyathi, Top Rank P296, 42 Complex Offloading and loading at all points, Nine Miles join P483, Cavan Farm pick and dro proceed to KwaMathukuza turn right Asiphephe Drive. Enter Industrial area pass N11 join Albert Street, turn left Kirkland Street, turn right Voortrekker St, turn left Terminus St enter Taxi Rank and return to Sutherland St, turn left York St or Hospital St and turn right Allen Street. Resctrictions ? no Restriction to and from.					
12.3	3 ROUTE 7MDAKANE TO NEWCASTLEFrom Mdakane approved Taxi Rank join P38 Road pick and drop Kilkeel, Mfundweni, Faibreeze join P296 Jokis, Springbok, Naas Farm, Kwaramlan, Mafahlawane, Ubuhlebomzinyathi, To Rank P296, 42 Complex Offloading and loading at all points, Nine Miles join P483, Cavan Farm pick and drop proceed to KwaMathukuza turn right Asiphephe Drive. Enter Industrial area pass N11 join Albert Street, turn left Kirkland Street, turn right Voortrekker St, turn left Terminus St enter Taxi Rank and return to Sutherland St, turn left York St or Hospital St and turn right Allen Street. Resctrictions ? no Restriction to and from.					
12.4		Sharpston Farm, Kwa St, turn lef	E TO NEWCASTLE From Mdakane Taxi Rank e Lake, Kalvlakte, Mbabane, Emoyeni, ntende Mathukuza join N11 via Emmasotsheni enter t Terminus St enter approved Newcastle Taxi n no restriction to and from. Offloading and loa	eka, Ha Allen S Rank a	aalboom, join P296 Nine St, turn left Kirkland Stre and return.	e Miles join P283, Cavan

			<b>transport</b> Department: Transport <b>Province of KwaZulu-Natal</b>			GAZETTE LGKZNG44-2016- OCT REGION: ALL
1)	Ар	plication N	lumber: APP0082382	2)	Gazette Number: LG	KZNG44-2016-OCT
3)	ĪD	NO. 56110	E MVELASE 75256080 BUHLEBUYEZA TAXI ASSOCIATION	4)	Applicant Address: P.O BOX 1013 CATO RIDGE KWAZULU-NATAL	
					3680	
5)			nce Holder: NOT APPLICABLE APPLICABLE	6)	Existing Licence Hol NOT APPLICABLE	der Address:
7)	Ту	pe of appli	cation: NEW OPERATING LICENCE	8)	Operating Licence N	umber: LKNKZN0128992
9)	Ve	hicle Type	: MINIBUS	10)	1 X 15 (SEATED) + 0	(STANDING)
11)	Re	gion: UMG	GUNGUNDLOVU			
12.1		ROUTE 1 CATO RIDGE TO PIETERMARITZBURG From Cato Ridge Taxi Rank turn right into N3 turn left into R603 pick up and drop turn right to Umlaas Road into N3 turn left to Alen Paton Avenue drop off only enter Chief Albert Luthuli turn right into Langa Libalele Street,turn left Retief Street,turn left to Pietermaritz,turn right to Boshoff Street,turn right Hoseenhaffejjee Street turn left Hoosen Haffejee terminal No.1 Taxi Rank. OUTBOUND From Taxi Rank into Haffwjee street,turn right Masukwana Road,turn left to Old Main Road,turn right into N3,turn left R103,and turn left to Cato Ridge Taxi rank.				Langa Libalele Street,turn affejjee Street turn left
12.2		ROUTE 2 NTUKUSWENI TO CATO RIDGE From Ntukusweni Rank (KwaNyoni) to Sihonqane Dive pass St Julius School,turn left Mashayibobu Road to kwaJabula Lion Park Road return to Sihonqane Drive,turn right to Makhanda Road,turn right to Maqatha Road (Siweni)and return left to Mzomunye Road,turn left to Sihonqane Drive,turn left to Makati Road Nconcosi Pick Up and Drop,turn left to Sihonqane Drive,turn left into Vonono Road,tuen right into Sihonqane Road,turn right into Manqini Road,turn right to M52,turn right pick up and drop R103,turn right into Cato Ridge Taxi Direct and return.				
12.3		ROUTE 3 NTUKUSWENI TO PIETERMARITZBURG From Ntukukusweni Rank(kwaNyoni) to Sihonqane Drive pass St Julius School,turn left Mashayibomvu Road to kwaJabula Lion Park Road return to Sihonqane Drive,turn right to Makhanda Road,turn right to Manqatha Road (Siweni) and return left to Mzomunye Road,turn left to Sihonqane Drivd,turn left into Makati road Nconcosi pick up and drop,turn left to Sihonqane Drive,turn left into Vonon Vonon Road,turn right to M52,turn right pick up and drop R103,turn right into N3 turn left into R603 pick up and drop turn right to Umlaas Road into N3 turn left to Alen Paton Avenue drop off only enter Chief Albert Luthuli turn right into Langa Libalele Street,turn left Retief Street,turn left to Pietermaritz,turn right to Boshoff Street,turn rihgt Hoseen Haffejje Street,turn left Hoosen haffejjee terminal No.1 Taxi Rank direct and return.				



Department: Transport **Province of KwaZulu-Natal** 



OCT REGION: ALL

#### 12.4 **ROUTE 4** UMSUNDUZI TO PIETERMARITZBURG From uMsunduzi(kwaximba) Taxi Rank right into M54 pass Emkhathini Primary School,turn left to Muthi Road (Mvweni)return to M54 pick and drop turn left cross the Bridge (uMngeni)Etheku Store turn back to D1004,turn right into M54 until kwaXimba Taxi Rank.From kwaximba Taxi Rank join M52(Magayisa Road)pick and drop,turn right to Eddie Hagan drive, turn right R103, turn right into N3 turn left into R603 pick up and drop turn right to Umlaad Road into N3 turn left Alen Paton Avenue drop off Only enter Chief Albert Luthuli turn right into Langa Libalele street, turn left Retief Street, turn lft to Pietermaritz, turn right to Boshoff street, turn right Hoseen Haffejee Terminal No.1 taxi Rank direct and return. (ii)From uMsunduzi (kwaXimba) Taxi Rank,turn right to M52 enter the pick point No.3(kwaMdluli),turn left Nagle Dam Road (M52)pass No.8,No.7,No.6,No.5,No.4,No.3,No.2,No.1 pick up and drop,turnright to Mbava & Nagle Dam pick up drop and turn back into M52 to enter the Pick point No.3 (kwaMdluli), turn right cross the Bridge strictly no pick up until R103 pick up and drop, turn right into N3 turn left to Alen Paton Avenue drop off only enter Chief Albert Luthuli turn right into Langa Libalelel Street turn left Retief Street turn left to Pietermaritz turn right to Boshoff Street, turn rihgt Hoseen Haffejee street, turn left Hoosen Haffejee Terminal No.1 Taxi Rank direct and return. (iii)From uMsunduzi (kwaXimba) Taxi Rank,turn right to M54 enter Isithumba pick point No.1 pass Isithumba touism, pass iNtongela School (Isikhelekehle) join R103 pass Inchanga no pick up, enter radhor, R103 pick up and drop turn right into N3 turn left into R603 pick up and drop turn right to Umlaas Road into N3 turn left to Alen Paton Avenue drop off only enter Chief Albert Luthuli turn right into Langa Libalele Street, turn left Retief Street,turn left to Pietermaritz,turn right to Boshoff street,turn right Hosseen Haffejjee Street,turn left Hoosen Haffejee Terminal No.1 Taxi rank direct and return. 12.5 ROUTE 5 MSUNDUZI TO CATO RIDGE From uMsunduzi (kwaXimba) Taxi Rank right into M54 pass Emkhambathini Primary School,turn left to Muthi Road (Mvweni) return to M54 pick and drop, turn left cross the Bridge(uMngeni) until Etheku Store, turn back to D1004,turn right into M54 until kwaXimba Taxi rank.From kwaXimba Taxi Rank join M52(Magayisa Road) pick and drop, turn right to Eddie Hagan Drive, turn right R103, turn right into Cato Ridge Taxi Rank direct and return. 12.6 ROUTE 6 MSUNDUZI TO CAMPERDOWN from uMsunduzi (kwaXimba) Taxi Rank right into M54 pass Emkhambathini Primary Shool,turn left to Muthi Road (Mvweni) return to M54 pick and drop,turn left cross the Bridge (uMngeni) until Etheku Store,turn ack to D1004,turn right into M54 until kwaXimba Taxi Rank.From KwaXimba Taxi Rank join M52(Magayisa Road) pick and drop turn right to Eddie Hagan Drive turn right R103 turn right into N3 turn left into R603 turn right into R603 into Camperdown Taxi Rankdirect and return.

8		<b>transport</b> Department:			GAZETTE
		Transport Province of KwaZulu-Natal			ОСТ
					REGION: ALL
	•	Number: APP0082387	2)	Gazette Number: LGI	KZNG44-2016-OCT
Í ID	<b>NO.</b> 69102	V MAGWAZA 235461088 LINDELANI TAXI ASSOCIATION	4)	Applicant Address: F2178 INDLULAMITH NTUZUMA TOWNSHI 4359	
	<b>kisting Lice</b> NO. 63032	ence Holder: DS SIKOSANA 50399088	6)	Existing Licence Hol A833 CONGELLA RD KWAMASHU, DURBA KWA ZULU NATAL KWA-ZULU NATAL 4360	
7) Ty	vpe of appl	ication: NORMAL TRANSFER	8)	Operating Licence N	umber: LKNKZN0146124
9) Ve	ehicle Type	: NOT AVAILABLE	10)	1 X 12 (SEATED) + 0	(STANDING)
11) Re	egion: GRE	ATER NORTH			
12.1	N.B. ALL	THE ROUTES BELOW (ROUTES 1-7) ORIGIN	IATE I	FROM THE ABOVE RC	UTES. A, B OR C.
12.2	FORWARD ROUTE 1A INANDA ROAD (M21), INTO INANDA HIGHWAY, BACK INTO INANDA ROAD (M21) INTO SEA COW LAKE ROAD, RIGHT INTO NORTH COAST ROAD, INTO UMGENI ROAD, INTO SOLDIERS WAY, RIGHT INTO FIELD STREET AND PROCEED TO SOLDIERS WAY TAXI RANK, OR ALONG FIELD STREET, LEFT INTO LEOPOLD STREET, RIGHT INTO WARWICK AVENUE, LEFT INTO ETNA LANE PROCEEDING TO WARWICK AVENUE/CANONGATE ROAD TAXI RANK. 2 RETURN ROUTE (1.4)				
	<ul> <li>7.1. DURBAN TO LINDELANI</li> <li>From Canongate Road /Warwick Avenue Taxi Rank, right into Etna Lane, left into Warwick Avenue, right into Alice Street, left into Albert Street, into Umgeni Road, along Umgeni Road, into North Coast Road, left into Sea Cow Lake Road, into Inanda Road (M21), into Inanda Highway, left into Newlands West Drive, along Newlands West Drive, right into Castlehill Drive, left into Newlands Express Way and proceed to Lindelani using either Route 1.1,1.2,or 1.3 above in reverse direction.</li> <li>7.2 ALTERNATIVELY</li> <li>Inanda Road (M21), left into Briadale Drive, left into Hilldale Drive, right into Castlehill Drive, right into Newlands Express Way and proceed.</li> </ul>				
12.3	RETURN	ROUTE (1.6)	,		
	7.3 From Canongate Road/Warwick Avenue Taxi Rank, right into Etna Lane, left into Warwick Avenue, right into Alice Street, right into Alice Street, right into Market Road, right into Leopold Street, into Canongate Road, into the Western Freeway (N3), into the on- ramp to the N2, along the N2, left into the off-ramp to Inanda Road, left into Inanda Road (M21, into Inanda Highway, and proceed as per the return Route 7.1 and alternative route 7.2 above.				
12.4	RETURN ROUTE 1B FROM SOLDIERS WAY TAXI RANK, RIGHT INTO FIELD STREET, INTO ALBERT STREET, INTO UMGENI ROAD (R102), INTO NORTH COAST ROAD, LEFT INTO SEA COW LAKE ROAD, INTO INANDA ROAD (M21), ALONG INANDA ROAD, INTO INANDA HIGHWAY AND CONTINUE AS PER THE RETURN ROUTES IN 1A OR 1C ABOVE.				
	ALTERNATIVELY FROM SOLDIERS WAY TAXI RANK, RIGHT INTO FIELD STREET, LEFT INTO LEOPOLD STREET, ALONG LEOPOLD STREET, INTO CANONGATE ROAD, INTO THE N3, WESTBOUND, ALONG THE N3, INTO THE ON-RAMP TO THE N2, ALONG THE N2, LEFT INTO INANDA ROAD OFF-RAMP, LEFT INTO INANDA ROAD (M21), INTO INANDA HIGHWAY AND CONTINUEAS PER ANY OF THE ABOVE ROUTES.				

X		transport Department: Transport Province of KwaZulu-Natal	GAZETTE LGKZNG44-2016- OCT REGION: ALL
12.5	Cannonga	TIVELY iers Way Taxi Rank, right into Field Street, left into te Road, into the N3, Westbound, along the N3, in ad off ramp, left into Inanda Road (m21), into Inan	to the on- ramp to the N2, along the N2, left into
12.6	FORWAR	) ROUTE	
	1.7 LINDE	ELANI TO POINT	
	Coast Roa right into E Street, righ	d, into Umgeni Road(R102), left into Argyle Road,	
12.7	FORWAR	) ROUTE	
	3. LINDEL	ANI TO PHOENIX TAXI RANK	
	into Ithend	ele Drive, left into Ntuzuma Access Road, into Ind	Street into Vxamu Drive, right into Ihobhe Drive, right ustrial Park Road, left into Phoenix Highway, right a direct and return along the same route in reverse.
12.8	FORWAR	) ROUTE	
	5.1. From Mpangele KwaMashi Umhlanga		Road, along Malandela Road, right into the on-ramp to naldo Road, left into Umhlanga Rocks Drive, along Tanager Way and proceed to an approved Taxi
	ALTERNA	TE 2	
	ramp to M Drive, alor	lashu Highway (M25), left into the on-ramp to the N 41, right into M41, along M41, left into Umhlanga F Ig Umhlanga Rocks Drive, turn right into Lighthous Taxi Rank on Tanager Way direct and return along	Rocks Drive off-ramp, turn left into Umhlanga Rocks e Road, left into Tanager Way and proceed to the
12.9	FORWAR	D ROUTE	
	From Lind (M21), into into Prosp Old South	o Inanda Highway, into Inanda Road, turn right into	as per 3,4 and 5 described above, into Inanda Road the N2 on-ramp, into the N2, along the N2, turn left Road (R102), along Prospecton Road, turn left into nk in Isipingo Central Business District direct and
12.10	7.4. From Coast Roa		o Albert Street, into Umgeni Road (R102), into North (21), along Inanda Road, into Inanda Highway and



Department: Transport **Province of KwaZulu-Natal** 



**REGION: ALL** 

12.11 FORWARD ROUTE

4. LINDELANI TO KWAMASHU STATION – TOWN CENTRE From Lindelani Taxi Rank along the routes detailed above within Lindelani area, into Newlands Express Way, left into Mpangele Road, left into Malandela Road and proceed along Malandela Road to KwaMashu Main/Malandela Road Taxi Rank at the Town Centre direct and return along the same Route in reverse.

8		Department:	GAZETTE LGKZNG44-2016-			
		Transport Province of KwaZulu-Natal	OCT REGION: ALL			
12.12		ED ROUTES NI TAXI ASSOCIATION				
	Route 1 LINDELAN	NI TO DURBAN				
	1.1 FORV	VARD ROUTE				
	From an informal Rank (KwaNdlanzi), Lindelani on New Road, along New Road, left into Vxamu Avenue, OR, (right into Dukuza Street, left into Street No.106604), right into Street No.106487, along Street No.106487, turn right into Street No.106585, into Street No.106583, right into Ingcebo Drive, left into Newlands Express Way, right into Khangela Street, along Khangela Street, right into Newlands Express Way, left into Castlehill Drive, left into Hilldale Drive, right into Briardale Drive, right into Inanda Road (M21).					
	1.2 FORW	ARD ROUTE				
	From an informal Rank (KwaNdlanzi), Lindelani on New Road, along New Road, left into Newlands Express Way, turn right into an unnamed Road to the Quarry, along this road passing the Road to Emolweni Cemetry, continue until the Quarry and return along the same route to Newlands Express Way, turn right into Newlands Express Way, turn right into Dukuza Road, turn right into Newlands Express Way, left into Khangela Street, along Khangela Street, right into Newlands Express Way, left into Hilldale Drive, right into Briardale Drive, right into Inanda Road (M21).					
	1.3 FORWARD ROUTE					
	From an informal Taxi Rank on Dukuza Street Lindelani near Newlands Express Way (dirt road), along Dukuza Street, into Vxamu Avenue, right into Street No.106487. along Street No.106487, turn right into Street No.106585, into Street No.106583, right into Ingcebo Drive, left into Newlands Express Way, right into Khangela Street, along Khangela Street, right into Newlands Express Way, left into Castlehill Drive, left into Hilldale Drive, right into Briardale Drive, right into Inanda Road (M21).					
	N.B. ALL THE ROUTES BELOW ORIGINATE FROM THE ABOVE STARTING POINTS.					
		TE ROUTE: /ARD ROUTE				
	Coast Roa Soldiers V	ad, into Umgeni Road (R102), into Soldiers Way, r	Road (M21), into Sea Cow Lake Road, right into North right into Pine Street into Field Street and proceed to Street, right into Warwick Avenue, left into Etna Lane			
	1.5 FORWARD ROUTE					
	Inanda Road (M21), into Inanda Highway, back into Inanda Road (M21), right into an on-ramp to the N2, left into New Umgeni Road (M19), along M19, right into Alpine Road (M10), into Brickfield Road, right into Randles Road, left into an on-ramp to the N3, Eastbound, along the N3, into Commercial Road, left into Field Street, and proceed to Soldiers Way Taxi Rank, OR along Field Street, left into Leopold Street, right into Warwick Avenue, left into Etna Lane and proceed to Warwick Avenue/Canongate Road Taxi Rank.					
	1.6 FORWARD ROUTE					
	Inanda Road (M21), into Inanda Highway, back into Inanda Road (M21), right into the on-ramp to the N2, along the N2, left into the N3 off-ramp, along the N3, into Commercial Road, left into Field Street and proceed to Soldiers Way, OR along Field Street, left into Leopold Street, right into Warwick Avenue, left into Etna Lane and proceed to Warwick Avenue/Cannongate Road Taxi Rank.					

X	transport         Department:         Transport         Province of KwaZulu-Natal	GAZETTE LGKZNG44-2016- OCT REGION: ALL		
12.13	LINDELANI TO POINT FORWARD ROUTE 2 INANDA ROAD (M21), INTO INANDA HIGHWAY, BACK INTO INANDA ROA ROAD, RIGHT ITNO NORTH COAST ROAD, INTO UMGENI ROAD, LEFT I BRICKHILL ROAD, INTO POINT ROAD, RIGHT INTO BAY TERRACE, RIG INTO ORDINANCE ROAD, LEFT INTO SOLDIERS WAY, RIGHT INTO QUE STREET, AND PROCEED TO SOLDIERS WAY TAXI RANK, OR, LEFT INT WARWICK AVENUE, LEFT INTO ETNA LANE AND PROCEED TO WARWI RANK.	NTÒ ARĜYLE ROAD, RIGHT INTO HT INTO STANGER STREET, LEFT EEN STREET, RIGHT INTO FIELD O LEOPOLD STREET, RIGHT INTO		
12.14	<ul> <li>LINDELANI TO PINETOWN FORWARD ROUTE 3 2.1</li> <li>INANDA ROAD (M21), INTO INANDA HIGHWAY , BACK INTO INANDA ROAD (M21), RIGHT INTO THE ON- RAMP TO THE N2, RIGHT INTO UMGENI ROAD (M19), ALONG M19,, TURN RIGHT INTO BLAIR ATHOLL ROAD (M32), INTO SHEPSTONE ROAD (M32), OR LEFT INTO CHELSEA AVENUE. LEFT INTO ESCOM ROAD, RIGHT INTO ST. JOHN'S AVENUE, RIGHT INTO OLD MAIN ROAD, LEFT INTO CROMPTON ROAD, RIGHT INTO HILL STREET AND PROCEED TO THE END POINT DIRECT AND RETURN. 2.2</li> <li>ALONG THE ABOVE ROUTES, INTO OLD MAIN ROAD, INTO RICHMOND ROAD, RIGHT INTO ALEXANDER ROAD, LEFT INTO ALBERT STREET, RIGHT INTO MALCOLM ROAD, RIGHT INTO CIRCUIT ROAD, INTO KYALAMI ROAD, RIGHT INTO HILLCLIMB ROAD, LEFT INTO TRAFFORD ROAD, RIGHT INTO ALEXANDER ROAD. TO THE END POINT ON ALEXANDER ROAD DIRECT AND RETURN.</li> </ul>			
12.15	LINDELANI TO KWAMASHU STATION -TOWN CENTRE FORWARD ROUTE 4 ALONG THE ROUTES DETAILED ABOVE WITHIN LINDELANI AREA (A, B EXPRESS WAY, LEFT INTO MPANGELE ROAD, LEFT INTO MALANDELA MALANDELA ROAD TO KWAMASHU MAIN/MALANDELA ROAD TAXI RAM AND RETURN ALONG THE SAME ROUTE IN REVERSE.	ROAD AND PROCEED ALONG		



ROUTE 1

12.16

## transport

Department: Transport Province of KwaZulu-Natal

GAZETTE

LGKZNG44-2016-OCT

**REGION: ALL** 

LINDELANI TO DURBAN FORWARD ROUTE A FROM AN INFORMAL RANK (KWANDLANZI) ON NEW ROAD, ALONG NEW ROAD, LEFT INTO VXAMU AVENUE, OR, (RIGHT INTO DUKUZA STREET, LEFT INTO STREET NO.106604), RIGHT INTO STREET NO.106487, ALONG STREET NO.106487, TURN RIGHT INTO STREET NO.106585, INTO STREET NO.106583, RIGHT INTO INGCEBO DRIVE, LEFT INTO NEWLANDS EXPRESS WAY, RIGHT INTO KHANGELA STREET, ALONG KHANGELA STREET, RIGHT INTO NEWLANDS EXPRESS WAY, LEFT INTO CASTLEHILL DRIVE, LEFT INTO HILLDALE DRIVE, RIGHT INTO BRIARDALE DRIVE, RIGHT INTO INANDA ROAD (M21). 1.2 From an informal Rank (Kwandlanzi ) Lindelani on New Road, along New Road, left into Newlands Express Way, turn right into an unnamed Road to the Quarry, along this road passing the Road to Emolweni Cemetery, continue until the Quarry and return along the same route to Newlands Express Way, turn right into Newlands Express Way, turn right into Dukuza Road, turn right into Newlands Express Way, left into Khangela Street, along Khangela Street, right into Newlands Express Way, left into Castlehill Drive, left into Hilldale Drive, right into Briadale Drive, right into Inanda Road (M21). 1.3 Forward Route From informal Taxi Rank on Dukuza Street Lindelani near Newlands Express Way (dirt road), along Dukuza Street, into Vxamu Avenue, right into Street No 106487, along Street No 106487, turn right into Street No 106585, into Street No 106583, right into Ingcebo Drive, left into Newlands Express Way, right into Khangela Street, along Khangela Street, right into Newlands Express Way, left into Castlehill Drive, left into Hilldale Drive, right into Briadale Drive, right into Inanda Road (21). NB ALL THE ROUTES BELOW ORIGINATE FROM THE ABOVE STARTING POINTS. ALTERNATE ROUTE: 1.4. FORWARD ROUTE Inanda Road (M21), into Inanda Highway, back into Inanda Road (M21), into Sea CowaLake Road, right into North Coast Road, into Umgeni Road (R102), into Soldiers Way TaxiRank, or Field Street, left into Leopold Street, right into Warwick Avenue, left into Etna Lane proceeding to Warwick Avenue/Canongate Road Taxi Rank. 1.5 FORWARD ROUTE Inanda Road (M21), into Inanda Highway, back into Inanda Road (M21), right into an on ramp to the N2, left into new Umgeni Road (M19), along M19, right into Alpine Road (M10), into Brickfield Road, right into Randles Road, left into an on ramp to the N3, Eastbound, along the N3, into Commercial Rao, left into Field Street, and proceed to Soldiers Way Taxi Rank, or along Field Street, left into Leopold Street, right into Warwick Avenue, left into Etna and proceed to Warwick Avenue/Canongate Road Taxi Rank. 1.6 FORWARD ROUTE Inanda Road (21), into Inanda Highway, back into Inanda Road (M21), right into the on ramp to the N2, along the N2, left into N3 off-ramp, along the N3, into Commercial Road, left into Field Street and proceed to Soldiers Way, or along Field Street, left into Leopold Street, right into Warwick Avenue, left into Etna Lane and proceed to Warwick Avenue/Canongate Road Taxi Rank. 12.17 LINDELANI TO UMHLANGA FORWARD ROUTE 5 ALONG THE ROUTES DISCRIBED IN (A, B OR C) ABOVE, INTO NEWLANDE EXPRESS WAY, LEFT INTO MPANGELE ROAD, ALONG MPANGELE ROAD, LEFT INTO MALANDELA ROAD, ALONG MALANDELA ROAD, RIGHT INTO THE ON-RAMP TO KWAMASHU HIGHWAY (M25), ALONG M25 INTO R102, LEFT INTO RINALDO ROAD, LEFT INTO UMHLANGA ROCKS DRIVE (M12), INTO LIGHTHOUSE ROAD TO AN APPROVED TAXI RANK ON TANAGER WAY. ALTERNATIVE ROUTE KWAMASHU HIGHWAY (M25), LEFT INTO THE ON-RAMP TO THE NATIONAL ROUTE (N2), ALONG THE N2, LEFT INTO THE OFF-RAMP TO M41, RIGHT ITNO M41, ALONG M41, LEFT INTO UMHLANGA ROCKS DRIVE OFF-RAMP, TURN LEFT INTO UMHLANGA ROCKS DRIVE, ALONG UMHLANGA ROCKS DRIVE, TURN RIGHT INTO LIGHTHOUSE ROAD, LEFT INTO TANAGER WAY AND PROCEED TO THE END POINT ON TANAGER WAY DIRECT AND RETURN ALONG THE SAME ROUTE IN REVERSE.



## transport

Province of KwaZulu-Natal

GAZETTE

LGKZNG44-2016-ОСТ

**REGION: ALL** 

12.18 LINDELANI TO PHOENIX TAXI RANK FORWARD ROUTE 3

INTO DUKUZA STREET, INTO VXAMU DRIVE, RIGHT INTO IHOLBHE DRIVE, RIGHT INTO ITHENDELE DRIVE, LEFT INTO NTUZUMA ACCESS ROAD, INTO INDUSTRIAL PARK ROAD, LEFT INTO PHOENIX HIGHWAY, RIGHT INTO PARTHENON STREET, LEFT AND PROCEED TO PHOENIX TAXI RANK DIRECT AND RETURN ALONG THE SAME ROUTE IN REVERSE.

			transport Department: Transport Province of KwaZulu-Natal			GAZETTE LGKZNG44-2016- OCT REGION: ALL
1)	Ар	plication N	lumber: APP0082391	2)	Gazette Number: LG	KZNG44-2016-OCT
3)	ID I	plicant: AZ NO. 59030 sociation:		4)	Applicant Address: M1463 TSHEKETSHI P O KWAMASHU 4360	EROAD
5) Existing Licence Holder: NOT APPLICABLE ID NO. NOT APPLICABLE			6)	Existing Licence Ho NOT APPLICABLE	lder Address:	
7)	Тур	be of appli	cation: NEW OPERATING LICENCE	8)	Operating Licence N	umber: NOTAVAILABLE
9)	Vel	nicle Type	: MINIBUS	10)	1 X 12 (SEATED) + 0	(STANDING)
11)	Re	gion: DUR	BAN CENTRAL			
12.1		SCHOLAF	S AND THEIR PERSONAL EFFECTS:			
KWA-MASHU TO BEREA PRIMARY STARTING AT 06HOO FROM HOME WITH ZAWADI MAJOZI AT HOUSE M1463 TSHEKETSHE ROAD, AND AT GATE M7464 NEXT DOOR AND PICK-UP HOPE ZULU AND ANDE KHENA, DRIVE STRAIGHT TO GATE MT467 SAME ROAD AND PICK UP ZIPHOZENKOSI MTHATHO, DRIVE JOIN BHUNGEZI ROAD, TURN LEFT TOWARDS INYALA ROAD STOP AT THE GATE L407 AND PICK UP THOBEKA, DRIVE TOWARDS ZULU ROAD AND STOP AT GATE F1313 ZULU ROAD PICK UP NDUMISO AND SIPHELELE AT THE GATE F1311 NEXT DOOR, THEN DRIVE STRAIGHT AND TU RN LEFT TO MALANDELA ROAD PAST PETROL STATION AND TURN RIGHT TO A SECTION SHAYAMOYA AREA PICK UP QINISO MYEZA AT GATE 220 SHAYAMOYA ROAD, DRIVE BACK TO MALANDELA ROAD AND TURN LEFT TOWARDS INANDI DRIVE TURN						KHENA, ATHATHO, HE GATE L407 313 ZULU IEN DRIVE ID TURN RIGHT TO OYA
	RIGHT TO INGOME ROAD AND TURN LEFT TO QUBUQUBU ROAD AND STOP AT GATE D303 AND PICK-UP MTHABISENG AND ABANDE NGWANE-DLAMINI DRIVE DOWN TO AMANZIMTOTI ROAD AND LEFT TO UMZINTO ROAD GATE CL27 PICK UP PHILASANDE AND SISANDA KHOMO GATE C129 DRIVE STRAIGHTTO M21 AND JOINING N2,JOINING N3 TORWARDS BEREA ROAD AND LEFT TO BEREA PRIMARY SCHOOLTHEN PARK VEHICLE UNTIL 14:15 PICK UP KIDS AND DRIVE BACK USING SAME ROUTE.					

		transport         Department:         Transport         Province of KwaZulu-Natal		GAZETTE LGKZNG44-2016- OCT REGION: ALL
1)	Application	Number: APP0082392	2)	Gazette Number: LGKZNG44-2016-OCT
3)	ID NO. 6802	: CLERMONT AND KWADABEKA TAXI	4)	<b>Applicant Address:</b> 6 UMNGENI LANE WYBANK 3610
5)	Existing Lic ID NO. 6505	ence Holder: BZ MAKHONZA 145317089	6)	Existing Licence Holder Address: 6 UMNGENI LANE WYEBANK, KLOOF KWAZULU-NATAL
7)	Type of app	lication: DECEASED TRANSFER	8)	3610 Operating Licence Number:
				LGKZN1503000449
9)	Vehicle Typ		10)	1 X 15 (SEATED) + 0 (STANDING)
11) 12.1		RBAN WEST		
12.2	From Cle Stapletor Street, tu Street, jo Warwick Route 0 CONDITI GENERA 1).PASSI STOPS,V 2) ON TH ENTERIM 3) ON TH 4) ENTR' PERMISS 5) WITHO ROUTE, PASSEN 6) AT RA IN THE D 7)RANK MUNICIF PROVINO 8) THE A HAS BEE SHOULD DUE TO THE BOA RETURN 9) THE V	A Road, turn right into M13 join N3,Western Fre rn left into Aliwal Street, turn left into Pine Street in Market Street, University Avenue turn right in Avenue, turn left into Cannongate Road onto N ONS ACONDITIONS APPLICABLE TO ALL ROUT ENGERS MAY BE PICKED UP AND/OR SET IN WHICH SHALL EXCLUDE BUS STOPS. IE INBOUND TRIP TO DURBAN, NO PASSEN NG THE N3, UNTIL REACHING UNIVERSITY IE TRIP TO MOLWENI WYEBANK, NO PASSEN Y OR RANKING ON PRIVATE PROPERTY IS SION OF THE LANDLORD, A COPY OF WHIC DUT HAVING ENTERED INTO AN AGREEME AS CONTEMPLATED BY SECTION 88(2) OF GERS ON SUCH AGREEMENT MUST BE SU NKS, WHETHER ON-STREET OR OFF-STRE DEMARCATED AREA MAY OCCUPY THE RAI PERMITS OR LETTERS OF AUTHORITY MUST CAL AREAS, IN PARTICULAR MAJOR TOWNS CIAL DESTINATIONS. LLOCATION OF ANY ROUTE OR PORTION ( EN APPROVED AND ALLOCATED IN GOOD F IT TRANSPIRE THAT THE ROUTE OR PORT IT HAVING BEEN APPROVED BASED ON IN	ES: DOWN IGERS AVENU ENGEI ENGEI ENGEI ENGEI ENGT 2 PPLIE ET, O NK. EX ST BE S AND OF RO FAITH TION 1 CORR H INST	right into Russell Street, turn left into Leopold hk No.231 Warwick Avenue and return with Ramp and use same route to Clermont Taxi Rank. ONLY AT DESIGNATED TAXI RANKS OR TAXI B MAY BE PICKED UPEN ROUTE FROM JE TAXI RANK NO.231 RS MAY BE SET DOWN UNTIL REACHING M13. PERMITTED WITHOUT THE WRITTEN ST BE SUPPLIED TO THE BOARD. TH OTHER OPERATORS ON A COMMON 000, THE PICKING UP OR SETTING OF D TO THE BOARD. NLY THE TAXIS THAT CAN BE ACCOMADATED (CESS VEHICLES MUST HOLD ELSEWHERE. PRODUCED IN RESPECT OF ALL RANKS IN CITIES AND IN PARTICULAR INTER- UTE IS SUBJECT TO THE CONDITION THAT IT AND THAT SUCH ROUTE WILL BE INVALID 'HERE OF WILL, OR HAS CAUSED CONFLICT ECT OR FALSE INFORMATION SUPPLIED TO ANCE THE OPERATING LICENCE MUST BE
12.3				WITHIN THE PROVINCE OF KZN ONLY.NO
12.4		OR SETTING DOWN OF PASSENGERS EN BEKA D TO DURBAN AND RETURN	RUUI	E
	from Kwa join Dinkl right into Russel S 231 War	a Dabeka D Taxi Rang, passing Kwa-Dabeka c eman Road, join Otto Volek Road, join Stapleto Grey Street, turn left into West Street, turn left treet, turn left into Leopold Street, turn right into	on Roa into Al o City N turn lef	rn right into North Road, turn right into 3rd Avenue, id, turn left to M13, join N3, Western Free Way, turn iwal Street, turn left into Pine Street, turn right into Market, University Avenue, turn right into Rank No. 't into Cannongate Road along N3 Off Ramp and Kwa Dabeka D Taxi Rank.

		transport		CAZETTE
2		Department:		GAZETTE
		Transport		OCT
Constant of the second s	and and	Province of KwaZulu-Nata		REGION: ALL
12.5	KK HOSTI	EL TO DURBAN AND RETU	RN	
	join Staple left into We Leopold S Warwick A	ton Road, turn right into M13 est Street, turn left into Ailwal treet, to City Market, Universi	Road, turn right into 12th Street join Dinkelr 3 join N3, turn right into Western Freeway, tu I Street, turn left into Pine Street, turn right i ity Avenue, turn right into Rank No. 231/ Wa ongate Road along N3 Off Ramp and using	urn right into Grey Street, turn nto Russel Street, turn left into arwick Avenue and return with
12.6	Kwa-Dabe	ka A to Durban		
	Dinkelmar turn right in into Russe Warwick A	n Road, joining Otto Volek Ro nto Grey Street turn left into V el Street, turn left into Leopolo venue and return with Warwi	ng KK Hostel turn left into North Road, turn r wad, join Stapleton Road, join M13, join N3 t West Street, turn left into Aliwal Street, turn d Street, to City market, University Avenue t ick Avenue turn left into Cannongate Road a d proceed to Kwa-Dabeka "A" Taxi Rank.	urn right into Western Freeway, left into Pine Street, turn right urn right into Rank No. 231
12.7	Clermont t	o Pinetown and return		
	Crompton Street into right into L	Street, turn right into Union L Hill Street Taxi Rank ans ret	o Clermont Road join Posselt Road join She Lane, turn left into Glenugie Road join Mood turn with Hill Street turn left into Moodie Stre mpton Street, turn left into shepstone Road ad to Clermont Taxi Rank.	lie Street, turn right into Hill eet join Glenugie Road, turn
12.8	Clermont t	o Westmead and return		
	Crompton Richmond	Street, turn right into Laught Road, turn right into Trafford	rmont Road join Posselt Road join Shepstor Street, turn left into Glenugie Road, turn lef I Road join Goodwood Road, turn left into M the same route to Clermont Taxi Rank.	t into Old Main Road, join
	(ii) Clermo	nt to Westmead/Metrofile and	d Return	
	Crompton Richmond	Street, turn right into Lauth S	o Clermont Road join Posselt Road join She Street, turn left into Glenugie Road, turn righ I Road join Hillclimb Road to Monza to a dea ute.	t into Old Main Road join
	(iii) Clermo	ont to Westmead/bakery and	return	
	Crompton Richmond into Clark	Street, turn right into Lauth S Road, turn right into Alexand	o Clermont Road join Posselt Road Shepsto Street, turn left into Glenugie Road turn right der Road, turn left to Malcolm Road, turn rig r Road to a designated Taxi Stop and returr	t into Old Main Road join ht into Circuit Road, turn right
12.9	KWA-DAB	EKA A TO PINETOWN AND	RETURN	
	Dinkelmar left into Gl Street, turi	n Road, turn right into Shepste enugie Road joining Moodie 3 n left into Moodie Street join ( to Shepstone Road turn right	ng KK Hostel turn left into North Road, turn one road, turn right into Crompton Street, tu Street, turn left into Hill Street, into Hill Street Glenugie Road turn right into Lauth Street, t into Dinkelman road turn left into North Roa	urn right into Union Lane, Turn et Taxi Rank and return with Hill turn left into Crompton Street,
12.10	KWA-DAB	EKA D TO PINETOWN		
	join Dinkel turn left inf Street, turn turn left inf	man Road, turn right into She to Glenugie Road join Moodie n left into Moodie Street join (	ng Kwa- Dabeka Clinic turn right into North epstone Road, turn right into Crompton Stre e Street, turn right into Hill Street, into Hill Ta Glenugie road, turn right into Lauth Street, t nt into Dinkelman road, turn left into 1st aver	eet, turn right into Union Lane, axi Rank and return with Hill urn left into Crompton Street,

	transport         Department:         Transport         Province of KwaZulu-Natal	GAZETTE LGKZNG44-2016- OCT REGION: ALL	
12.11	ROUTE6 A KK HOSTEL TO PINETOWN From KK Rank turn left into North Road, turn right into 12th Street, join D Road, turn right into Crompton Street, turn right into Union Lane, turn left turn left into Hill Street into Hill Street Taxi Rank and return with Hill Street Glenugie road, turn right into Lauth Street, turn left into Crompton Street, into Dinkelman road, turn right into 1st Avenue, turn left into North Road,	into Glenugie road, join Moodie Street, et, turn left into Moodie Street, join turn left into Shepstone Road, turn right	
12.12	<ul> <li>ROUTE 7 A         <ul> <li>(i) KK HOSTEL TO WESTMEAD/ MOTALA FARM AND RETURN</li> <li>From KK Taxi Rank turn left into North Road, turn right into 12th Street, join Dinkelman Road, turn right into Shepstone Road, turn left into Crompton Street, turn right into Lauth Street, turn left into Glenugie Road, turn into Old Main Road, Richmond Road, turn right into Trafford Street, join Goodwood Road, turn left into Maroad to a designated taxi stop and return along the same route to KK Taxi Rank.</li> </ul> </li> </ul>		
	(ii) KK TO WESTMEAD/ METROFILE AND RETURN From KK Taxi Rank turn left into North Road, turn right into 12th Street jo Road, turn right into Shepstone Road, turn right into Crompton Street, tur Glenugie Road, turn right into Old Main Road, Richmond Road, turn right to Monza Road to a designated taxi stop, and return along the same rout	rn right into Laught Street, turn left into t into Trafford Street join Hillclimb Road,	
	(iii) KK TO WESTMEAD/BAKERY AND RETURN From KK Taxi Rank turn left into North Road, turn right into 3rd Avenue jo Road, turn right into Shepstone Road, turn right into Crompton Street, tur Glenugie Road, turn right into Old Main Road, Richmond Road, turn right Malcom Road, turn right into Circuit Road, turn right into Clark Road, turn designated taxi stop, and return along the same route to KK Taxi Rank.	rn right into Laught Road, turn left into t into Alexander Road, turn left into	

	transport Department: Transport Province of KwaZulu-Natal		GAZETTE LGKZNG44-2016- OCT REGION: ALL
1)	Application Number: APP0082397	2)	Gazette Number: LGKZNG44-2016-OCT
3)	Applicant: A KHAN ID NO. 5703275119083 Association: NORTHERN SUBURBS TAXI ASSOCIATION	4)	Applicant Address: P O BOX 416 LUXMI PMBURG 3201
5)	Existing Licence Holder: S NAICKER ID NO. 6703135222084	6)	Existing Licence Holder Address: 55 BRIXHAM ROAD ORIENT HEIGHTS KWAZULU-NATAL KWA-ZULU NATAL 3201
7)	Type of application: NORMAL TRANSFER	8)	Operating Licence Number: LKNKZN0155282
9)	Vehicle Type: NOT AVAILABLE	10)	1 X 12 (SEATED) + 0 (STANDING)
11)	Region: UMGUNGUNDLOVU		

		<b>transport</b> Department: Transport Province of KwaZulu-Natal	GAZETTE LGKZNG44-2016- OCT REGION: ALL
12.1	4. NORTH	HDALE N0.4 – OLYMPIA WAY	
	INBOUND		
		gin): Regina/Reservoir- Northdale Primary Schonation): Freedom Square Terminal No2—off Cl	
	ROUTE:		
	Regina, O	lympia, Deccan, Balhambra, Naidoo, Chota Mo	tala (Old Greytown), Bhambatha (Greytown), Church.
		ND gin): Freedom Square Terminal No2 –off Churc nation): Regina/Reservoir – Northdale Primary	
		t, Langalibalele (Longmarket), Murphy, Church alhambra, Deccan, Olympia, Regina, Reservoir	Bhambatha (Greytown), Chota Motala (Old Greytown), , return Regina.
	ALTERNA	TIVE ROUTING	
	OUTBOU	ND	
	A Church,	New Greytown, Old Greytown.	
	RESTRIC	TIONS	
	and in Ohr		Road from Manchester Road to Old Greytown Road, d. Along this section of the route, the loading of
	Baijoo : Al Boshop: C Cora : Dec Daphine Deccan : J Dresda : M East: Chui East : Lon Failsworth Judith Khan : Lor Old Greyto Maning: I Marion Martha : M Minerva Mysore : o Naidoo : k Nerina Old Greyto Old Greyto Old Greyto	Khan – Old Greytown landale – Naidoo church Loop ccan _ Lornelia Judith – Olympia Marion Olympia rch _Loop gmarket _ Church	

	Departm Transpor			GAZETTE LGKZNG44-2016- OCT
	Annelia stiene Neurokane A	<b>DD0000400</b>	•	REGION: ALL
1)	Application Number: A		2)	Gazette Number: LGKZNG44-2016-OCT
3)	Applicant: ME MASING ID NO. 7411240494080 Association: ESIKHAW	A /INI TAXI ASSOCIATION	4)	Applicant Address: PO BOX 3147 ESIKHAWINI 3887
5)	Existing Licence Hold ID NO. 6404155673088	ər: MD MASINGA	6)	<b>Existing Licence Holder Address:</b> P O BOX 2084 EMPANGENI KWAZULU-NATAL KWA-ZULU NATAL 3880
7)	Type of application: R TRANSFER	ENEWAL AND DECEASED	8)	Operating Licence Number: LKNKZN0120112
9)	Vehicle Type: MINIBUS	S ΤΑΧΙ	10)	1 X 9-16 (SEATED) + 0 (STANDING)
11)	Region: UTHUNGULU			
12.1	ROUTE 1. ESIKHAWINI TO RIG	CHARDSBAY		
	carry straight down t	ne B10 (P106), past Madlanka	ala, turn righ	ight into Mdlebe Mpuma (east), into Meloni (P106) it into R34 (John Ross Parkway), turn left West left into Taxi City Rank Richardsbay, return along
12.2	ESIKHAWINI TO RIC Depart Esikhawini R straight down the B1 Allee, 100 metres av Allee, off loading at A	0 (P106), past Madlankala, tu ay from the road, off loading a Amalgamated, Engine Garage	rn right into at bus stop ( , lkhwezi de	Adlebe Mpuma (east), into Meloni (P106), carry R34 (John Ross Parkway), turn right into Alumina (Maringini), return back straight across Alumina sport Bell, Shell Garage, ZCBF, Dollar Drive, turn k Richardsbay, and return along the same route
12.3	ESIKHAWINI TO EM Depart Esikhawini R left into R34 (John R and turn left into B R R34, turn right into M Empangni Circle, left	ank, turn left into Mthomboni F oss Parkway), straight into Ta ank, off loading then turn into laxwell Street, then left into Lc	nner Road, Main Road, ot 63 Taxi Ra into B-Rank	straight into D1567, turn right into N2 (freeway), turr off loading at Kentucky, Post Office, Emric Motors turn left and right Grantham Highway, back into ank, turn right into N2 (Ngoya x Roads) straight to t, turn right into Tanner Road, turn left into R34, righ return along the same route
12.4	ESIKHAWINI TO EM Depart Esikhawini R Ross Parkway), strai	ank, turn left into Mthomboni F ght into Main Road, off loading I Garage, turn right into Maxw	g at Speedy	ht into D1567, turn right into N2, left into R34 (John v, turn left into President Swart Avenue, off loading nen left into Lot 63 Taxi Rank Empangeni and returr
12.5	ESIKHAWINI (MPEN Depart Esikhawini Ta D887 to Mpembeni ( right into R34 (John	Lexon tea room), turn back alo	ong D887, s Vest Central	carry straight across Mdlebe Mpuma robots along traight down the B10 (P106), past Madlankala, turr I Arterial, carry straight to Bullion Boulevard, then

	transport Department: Transport Province of KwaZulu-Natal	GAZETTE LGKZNG44-2016- OCT REGION: ALL
12.6	ROUTE 6. ESIKHAWINI (PORT DUNFORD) TO EMPANGENI Depart Esikhawini Rank to Port Dunford, along D537 to kwaMoli tea room and turn D1597, straight to Masongo X Roads, turn left into Mdlebe Mpuma, right into Melor the B10 (P106), past Madlankal, turn left into R34 (John Ross Parkway), turn left in Kentucky, Post Office, Emric Motors, left into B-Rank, back into Main Road, left and turn right into Maxwell Street, then left into Lot 63 Taxi Rank Empangni, and return	hi (P106), carry straight down hto Tanner Road, offloading at d right into Grantam Highway,
12.7	<ul> <li>ROUTE 00 CONDITIONS:</li> <li>1.PASSENGERS MAY BE PICKED UP AND/OR SET DOWN ONLY AT DESIGNA TAXI RANK OR TAXI STOP, WHICH SHALL EXCLUDE BUS STOPS.</li> <li>2.ENTRY OR RANKING ON PRIVATE PROPERTY IS NOT PERMITTED WITHOU WRITTEN PERMISSION OF THE LANDLORD, A COPY OF WHICH MUST BE SUPPLIED TO THE BOARD.</li> <li>3.WITHOUT HAVING ENTERED INTO AN AGREEMENT WITH OTHER OPERAT ON A COMMON ROUTE, AS CONTEMPLATED BY SECTION 88(2)(B) OF ACT 22 OF 2000, THE PICKING UP OR SETTING DOWN OF PASSENGERS ON SUCH ROUTE IS NOT PERMITTED. A COPY OF SUCH AGREEMENT MUST B SUPPLIED TO THE BOARD.</li> <li>4.AT RANKS, WHETHER ON – STREET OR OFF – STREET, ONLY THE TAXIS THAT CAN BE ACCOMODATED IN THE DEMARCATED AREA MAY OCCUPY T RANK, EXCESS VEHICLES MUST HOLD ELSEWHERE AT DESIGNATED HOLDING AREAS.</li> <li>5.RANK PERMITS OR LETTERS OF AUTHORITY MUST BE PRODUCED IN RESPECT OF ALL RANKS IN MUNICIPAL AREAS, IN PARTICULAR MAJOR TOWNS AND CITIES AND IN PARTICULAR INTER-PROVINCIAL DESTINATIONS.</li> <li>6.THE ALLOCATION OF ANY ROUTE OR PORTION OF A ROUTE IS SUBJECT TO THE CONDITION THAT IT HAS BEEN APPROVED AND ALLOCATED IN GOOD FAITH AND THAT SUCH ROUTE WILL BE INVALID SHOULD IT TRANSPIRE THAT THE ROUTE OR IT HAVING BEEN APPROVED BASED ON INCORRECT OR FALSE INFORMATION SUPPLIED TO THE BOARD OR AS A RESULT OF AN ERROR. IN SUCH INSTANCE THE OPERATING LICENCE MUST BE RETURNED TO THE BOARD FOR CORRECTION.</li> <li>7.THE VEHICLE MUST BE COVERED BY MOTOR VEHICLE INSURANCE AS W AS PERSONAL LIABILITY INSURANCE</li> </ul>	JT ORS E THE

		transport Department: Transport Province of KwaZulu-Natal		GAZETTE LGKZNG44-2016- OCT REGION: ALL
1)	Application	Number: APP0082405	2)	Gazette Number: LGKZNG44-2016-OCT
3)	ID NO. 68020	CLERMONT AND KWADABEKA TAXI	4)	Applicant Address: 6 UMNGENI LANE WYBANK PHASE 2
5)	Existing Lice ID NO. 6505 <sup>7</sup>	ence Holder: BZ MAKHONZA 145317089	6)	3610 Existing Licence Holder Address: 11 DAISY LANE WYEBANK KWAZULU-NATAL KWA-ZULU NATAL 3610
7)	Type of appl	ication: DECEASED TRANSFER	8)	Operating Licence Number: LKNKZN0146996
9)	Vehicle Type	: NOT AVAILABLE	10)	1 X 12 (SEATED) + 0 (STANDING)
11)	Region: DUF	RBAN WEST		
12.1	Kwa-Dabeka A to Durban From Kwa-dabeka A Taxi Rank, passing KK Hostel turn left into North Road, turn right into 3rd Avenue join Dinkelman Road, joining Otto Volek Road,join Stapleton Road, join M13, join N3 turn right into Western Freeway turn right into Grey Street turn left into West Street, turn left into Aliwal Street, turn left into Pine Street, turn right into Russel Street, turn left into Leopold Street, to City market, University Avenue turn right into Rank No. 231 Warwick Avenue and return with Warwick Avenue turn left into Cannongate Road along N3 off ramp and using th same route in the opposite direction and proceed to Kwa-Dabeka "A" Taxi Rank.			
	Clermont From Cler Stapleton Street,turr join Marke	to Durban and return mont Taxi Rank turn right into Clermont Road, Road, turn right into M13 join N3,Western Free	e Way, turn rig No.23	ght into Russel Street, turn left into Leopold Street, 1 Warwick Avenue and return with Warwick
12.3	Clermont From Cler Crompton Street into into Lauth	to Pinetown and return mont Taxi Rank turn right into Clermont Road Street,turn right into Union Lane, turn left into Hill Street Taxi Rank ans return with Hill Street	Glenug et turn	osselt Road join Shepstone Road,turn right into gie Road join Moodie Street,turn right into Hill left into Moodie Street join Glenugie Road,turn right epstone Road join Posselt Road join Clermont Road
12.4	(i)Clermon From Cler Crompton Richmonc Taxi Stop (ii) Clermon Richmonc Clermont (iii) Clerm From Cler Crompton Richmonc Richmonc	nt to Westmead and return mont Taxi Rank turn into Clermont Road join F Street,turn right into Laught Street,turn left into I Road,turn right into Trafford Road join Goodw and return along the same route to Clermont T ont to Westmead/Metrofile and Return mont Taxi Rank turn right into Clermont Road Street, turn right into Lauth Street,turn left into I Road,turn right into Trafford Road join Hillclim Taxi Rank along the same route. ont to Westmead/bakery and return mont Taxi Rank turn right into Clermont Road Street, turn right into Lauth Street,turn left into I Road,turn right into Lauth Street,turn I Street,turn right into Lauth Street,turn left into I Road,turn right into Alexander Road,turn left into I Road,turn right into Alexander Road to a designated	o Glen vood R Taxi Ra join Pc o Glenu b Roa join Pc Glenu to Malc	ugie Road,turn left into Old Main Road,join oad,turn left into Mahogany Road a to a designated ank. osselt Road join Shepstone Road,turn right into ugie Road,turn right into Old Main Road join d to Monza to a designated Taxi Stop and return to osselt Road Shepstone Road,turn right into

`		
	<b>transport</b> Department: Transport	GAZETTE LGKZNG44-2016-
	Province of KwaZulu-Natal	OCT REGION: ALL
12.5	Route 0	REGION. ALL
	CONDITIONS GENERAL CONDITIONS APPLICABLE TO AL 1).PASSENGERS MAY BE PICKED UP AND/OR SET DOWN STOPS, WHICH SHALL EXCLUDE BUS STOPS. 2)ON THE INBOUND TRIP TO DURBAN, NO PASSENGERS ENTERING THE N3, UNTIL REACHING UNIVERSITY AVENU 3)ON THE TRIP TO MOLWENI WYEBANK, NO PASSENGER 4)ENTRY OR RANKING ON PRIVATE PROPERTY IS NOT F PERMISSION OF THE LANDLORD, A COPY OF WHICH MUS 5)WITHOUT HAVING ENTERED INTO AN AGREEMENT WIT ROUTE, AS CONTEMPLATED BY SECTION 88(2) OF ACT 2 PASSENGERS ON SUCH AGREEMENT MUST BE SUPPLIE 6)AT RANKS, WHETHER ON-STREET OR OFF-STREET, ON THE DEMARCATED AREA MAY OCCUPY THE RANK. EXCI 7)RANK PERMITS OR LETTERS OF AUTHORITY MUST BE MUNICIPAL AREAS, IN PARTICULAR MAJOR TOWNS AND PROVINCIAL DESTINATIONS. 8)THE ALLOCATION OF ANY ROUTE OR PORTION OF RO HAS BEEN APPROVED AND ALLOCATED IN GOOD FAITH SHOULD IT TRANSPIRE THAT THE ROUTE OR PORTION DUE TO IT HAVING BEEN APPROVED BASED ON INCORRE THE BOARD OR AS RESULT OF AN ERROR.IN SUCH INST RETURNED TO THE BOARD FOR CORRECTION. 9)THE VEHICLE MUST BE COVERED BY MOTOR VEHICLE	I ONLY AT DESIGNATED TAXI RANKS OR TAXI MAY BE PICKED UPEN ROUTE FROM JE TAXI RANK NO.231 IS MAY BE SET DOWN UNTIL REACHING M13. PERMITTED WITHOUT THE WRITTEN ST BE SUPPLIED TO THE BOARD. TH OTHER OPERATORS ON A COMMON 000, THE PICKING UP OR SETTING OF ED TO THE BOARD. LY THE TAXIS THAT CAN BE ACCOMADATED IN ESS VEHICLES MUST HOLD ELSEWHERE. PRODUCED IN RESPECT OF ALL RANKS IN CITIES AND IN PARTICULAR INTER- UTE IS SUBJECT TO THE CONDITION THAT IT I AND THAT SUCH ROUTE WILL BE INVALID THERE OF WILL, OR HAS CAUSED CONFLICT VECT OR FALSE INFORMATION SUPPLIED TO TANCE THE OPERATING LICENCE MUST BE
	LIABILITY INSURANCE.	
12.6	ROUTE 1A KWA-DABEKA A TO PINETOWN AND RETURN From Kwa- Dabeka A Taxi Rank, passing KK Hostel turn left in Dinkelman Road, turn right into Shepstone road, turn right into left into Glenugie Road joining Moodie Street, turn left into Hill Street, turn left into Moodie Street join Glenugie Road turn righ turn left into Shepstone Road turn right into Dinkelman road tu "A" Taxi Rank	Crompton Street, turn right into Union Lane, Turn Street, into Hill Street Taxi Rank and return with Hill nt into Lauth Street, turn left into Crompton Street,
12.7	ROUTE 3 A KWA-DABEKA D TO PINETOWN From Kwa Dabeka, D Taxi Rank, passing Kwa- Dabeka Clinic join Dinkelman Road, turn right into Shepstone Road, turn righ turn left into Glenugie Road join Moodie Street, turn right into I Street, turn left into Moodie Street join Glenugie road, turn righ turn left into Shepstone Road, Turn right into Dinkelman road, proceed to Kwa Dabeka "D" Taxi Rank.	It into Črompton Street, turn right into Union Lane, Hill Street, into Hill Taxi Rank and return with Hill It into Lauth Street, turn left into Crompton Street,
12.8	ROUTE 4 A KWA-DABEKA D TO DURBAN AND RETURN From Kwa Dabeka D Taxi Rang, passing Kwa-Dabeka clinic tu join Dinkleman Road, join Otto Volek Road, join Stapleton Roa right into Grey Street, turn left into West Street, turn left into Al Russel Street, turn left into Leopold Street, turn right into City 231 Warwick Avenue and return with Warwick Avenue, turn le using the same route in the opposite direction and proceed to	ad, turn left to M13, join N3, Western Free Way, turn liwal Street, turn left into Pine Street, turn right into Market, University Avenue, turn right into Rank No. ft into Cannongate Road along N3 Off Ramp and
12.9	ROUTE 5A KK HOSTEL TO DURBAN AND RETURN From KK Taxi Rank turn left into North Road, turn right into 12 join Stapleton Road, turn right into M13 join N3, turn right into left into West Street, turn left into Ailwal Street, turn left into Pi Leopold Street, to City Market, University Avenue, turn right in Warwick Avenue turning left into Cannongate Road along N3 KK Hostel Taxi Rank	Western Freeway, turn right into Grey Street, turn ne Street, turn right into Russel Street, turn left into to Rank No. 231/ Warwick Avenue and return with

X		<b>transport</b> Department: Transport Province of KwaZulu-Natal	GAZETTE LGKZNG44-2016- OCT REGION: ALL
12.10	From KK I Road, turr turn left in Glenugie	EL TO PINETOWN Rank turn left into North Road, turn right into 1 n right into Crompton Street, turn right into Uni to Hill Street into Hill Street Taxi Rank and ret road, turn right into Lauth Street, turn left into	12th Street, join Dinkelman road, turn right into Shepstone ion Lane, turn left into Glenugie road, join Moodie Street, turn with Hill Street, turn left into Moodie Street, join Crompton Street, turn left into Shepstone Road, turn right t into North Road, turn right into and into KK Taxi Rank.
12.11	From KK Shepstone into Old M road to a d (ii) KK TO From KK Road, turr Glenugie to Monza (iii) KK TC From KK Road, turr Glenugie Malcom R	STEL TO WESTMEAD/ MOTALA FARM AND Taxi Rank turn left into North Road, turn right e Road, turn left into Crompton Street, turn rig lain Road, Richmond Road, turn right into Tra designated taxi stop and return along the sam WESTMEAD/ METROFILE AND RETURN Taxi Rank turn left into North Road, turn right n right into Shepstone Road, turn right into Cro Road, turn right into Old Main Road, Richmon Road to a designated taxi stop, and return alo WESTMEAD/BAKERY AND RETURN Taxi Rank turn left into North Road, turn right n right into Shepstone Road, turn right into Cro Road, turn right into Old Main Road, Richmon right into Shepstone Road, turn right into Cro Road, turn right into Old Main Road, Richmon	into 12th Street, join Dinkelman Road, turn right into ght into Lauth Street, turn left into Glenugie Road, turn right (fford Street, join Goodwood Road, turn left into Mahogany he route to KK Taxi Rank. into 12th Street join Dinkelman compton Street, turn right into Laught Street, turn left into nd Road, turn right into Trafford Street join Hillclimb Road, ong the same route to KK Taxi Rank. into 3rd Avenue join Dinkelman compton Street, turn right into Laught Road, turn left into nd Road, turn right into Laught Road, turn left into nd Road, turn right into Alexander Road, turn left into nd Road, turn right into Alexander Road to a

		transport Department: Transport Province of KwaZulu-Natal	2)		GAZETTE LGKZNG44-2016- OCT REGION: ALL
		Number: APP0082412	2)		VZING44-2016-001
	ID NO. 40070	ENRY MKHWANAZI 35441089 IMBALI UNIT 1&2 TAXI ASSOCIATION	4)	Applicant Address: PO BOX 19919 ASHBURTON PMBURG 3213	
	Existing Lice ID NO. NOT A	nce Holder: NOT APPLICABLE APPLICABLE	6)	Existing Licence Hole NOT APPLICABLE	der Address:
	<b>Type of appl</b> i CAPACITY A	ication: INCREASE IN CARRYING ND COV	8)	Operating Licence No LGKZN0403000985	umber:
9)	Vehicle Type	: MIDIBUS	10)	1 X 18 (SEATED) + 0	(STANDING)
11)	Region: UMO	GUNGUNDLOVU			
12.1	(Destination MosesMall (ORIGIN)) ROUTE : I ALTERNA Palfram, B Pietermari Sutherland ROUTE : I Notherland ROUTE : I Nkombe, N Moses Ma (ORIGIN): ROUTE : I NogwajaM NkaziHlala ALTERNA Thendele¥ F.J.Sithole INBOUND Nkonka, N Ntengu, N 2, HAREW DAMBULA Taxi Term (Longmart (KPC0093) MR7, Calu Langalibal (Edendale C19, C9, C)	<ul> <li><sup>A2</sup> (VIA MBABAZANE ROAD) INBOUND FRO on) : Slatter Street Taxi Terminal (KPC0023) R ohida (Edendale), Longmarket (Langalibalele), : Slatter Street Taxi Terminal (KPC0023) TO ( Pietermaritz, Pine, Moses Mabhida (Edendale TIVE ROUTES INBOUND A. Mathunga, Mbal suntine, Newport, Edendale, Langalibalele (Lon tz, West Street Bus/TaxiStation, West, Loop, Id , Ncema, Mbabazane, Mathunga.</li> <li>- IMBALI 1&amp;2 (VIA HLOKOHLOKO ROAD) IN er Street Taxi Terminal (KPC0023)</li> <li>Mathunga, Hlokohloko, Sigwaca, Hlakanyathik Ikwazi,Mpala,Sinkwazi, MbhelembheleNogwaj bhida(Edendale),Longmarket(Langalibalibalei Slatter Street Taxi Terminal (KPC0023) TO (I Pietermaritz, Pine, Moses Mabhida (Edendale) bhelebhele, Sinkwazi, Mpala, NkwaziKhombe anyathi,Sigwaca, Hlokohloko, Mathunga TIVE ROUTE A. Mathunga, Hlokohloko, Sigw (hombe, Nkwazi, Mpala, Sinkwazi, Mbhelemb e, Sutherland, Moses Mabhida(Edendale), Lon OUT BOUND :A. Pitermaritz, Pine, Moses Ma Xala, Mpunzi, Nogwaja, Mbhelembhele, Sinkw kazi, Hlalanyathi, Sigwaca, Hlokohloko, Mathu (OOD - PIETERMARITZBURG, 22069B22066 "Inbound"' Origin: Harewood Terminus (KPEI inal (KPC0093) ROUTE: C19, C9, Caluza, MF tet Street), Boshoff Street "Outbound"'' Origin: Destination: Harewood Terminus (KPEI inal (KPC0093) ROUTE: C19, C9, Caluza, MF tet Street), Boshoff Street "Outbound"'' Origin: Destination: Harewood Terminus (KPEI inal (KPC0093) ROUTE: C19, C9, Caluza, MF tet Street), Boshoff Street "Outbound"'' Origin: Destination: Harewood Terminus (KPEI inal (KPC0093) ROUTE: C19, C9, Caluza, MF tet Street), Boshoff Street "Outbound"'' C1 ele (Longmarket Street), Retief Street, Church ), Langalibalele (Longmarket Street), Retief St Caluza, MR7, Moses Mabhida (Edendale), Lar mons, Church Street, Boshoff Street "Outbourd et, Jabu Ndlovu Street, Moses Mabhida (Edendale), Lar mons, Church Street, Boshoff Street "Outbourd et, Jabu Ndlovu Street, Moses Mabhida (Edendale), Lar</li> </ul>	COUTE , Retie DESTI ) Suthe bazane ngmarl Edend: Edend: IBOUN Nkwazi ja, Mpi e), Ret DESTII )Suthe e, Then aca, H hele, N abhida vazi, M unga, B0005 (19, CS 19, CS	Mathunga, Mbabazar f, Pietermaritz, Slatter O NATION) : Mathunga Ro rand, Ncema, Mbabazz e, Ncema, Surtherland, E ket, Retief, Pietermaritz ale, Newport, Buntine, P  D FROM : Mathunga Ro , Ntengu,Ntiyane, Nqimf unzi, Nxala, Willofontein, ief, Pietermaritz, Slatter VATION): Mathunga Ro rland, F.J.Sithole, Willof dele, Nqomfi, Ntiyane, N lakanyathiNkwazi, Nteng logwajaMpunzi, Nxala, N ket (Langalibalele), Retie (Edendale) Sutherland, pala, Nkwazi, Khombe, So846, KZNBRCPMB05 Destination: Professor N ses Mabhida (Edendale) sor Nyembezi (Symons TE: Pietermaritz Street, , Caluza, MR7, Moses N t C19, C3 luza, MR7 Pietermaritz Street, Bour lele (Longmarket Street petermaritz Street, West Street petermaritz Street, West Street petermaritz Street, Bour	ne, Ncema, Sutherland, UTBOUND: FROM bad Terminus (KPE0002) ane, Mathunga Edendale, Newport, OUTBOUND : A. alframan, Edendale bad Terminus (KPE0002) ii, Thendele, , F.J.Sithole Sutherland, OUT BOUND: FROM ad Terminal (KPE0020) ontein, Nxala, Mpunzi, Vtengu, gu, Ntiyane, Nqomfi, Nkonka, Willowfontein, ef, Pietermaritz, Slatter F.J.Sithole, Willowfontein, thendele Nqomfi, Ntiyane, 15, HAREWOOD / lyembezi (Symons Centre) ), Langalibalele Centre) Taxi Terminal Pine Street, Edendale, Mabhida (Edendale), , Moses Mabhida ke Street, Church Street ), Retief Street, Pietermaritz Street Bus / Taxi Station,

	<b>transport</b> Department:         Transport         Province of KwaZulu-Natal	GAZETTE LGKZNG44-2016- OCT REGION: ALL
12.3	IMBALI 1&2 (VIA FJSITHOLE OR MTHOMBOTHI)	
	FROM (ORIGIN) : Mathunga Road Terminus (KPE0002) TO (DESTINATION): Slatter Street Taxi Terminal(KPC0023)	
	ROUTE : Mathunga, Sinkwazi,F.J.Sithole, Sutherland, Moses Mabhida (Ed (Langalibalele), Retief, Pietermaritz, Slatter	endale),Longmarket,
	OUTBOUND: FROM (ORIGIN) : Slatter Street Taxi Terminal (KPC0023) TO (DESTINATION): Mathunga Road Terminas (KPE0002)	
	ROUTE : Pietermaritz, Pine, Moses Mabhida Edendale, Sutherlands, F.J.S	ithole, Sinkwazi, Mathunga
	ALTERNATIVE ROUTE	
	INBOUND	
	A. Mathunga, Sinkwazi, Mbhelebhele,Sikale,Mthombothi,Sibhubhu, Surtherland, No Langalibalele (Longmarket), Retief, Pietermaritz	ses Mabhuda (Edendale),
	OUTBOUND:	
	A.1 Pietermaritz, West Street Bus/Taxi Station, West, Loop, Edendale, Sutherland, Mathunga	F.J.Sithole, Sinkwazi,
	A.2 Pietermaritz, West Street Bus/Taxi, Station, West, Burger, Edendale, Sutherland F.J.Sithole, Sinkwazi, Mathunga	l,
	A.3 Pietermaritz, West Street Bus/Taxi Station, West, Prince Alfred, Campdrift, Eder Sinkwazi, Mathunga	ndale, Sutherland, F.J.Sithole,
	B.1 Pietermaritz, West Street Bus/Taxi Station Station, West, Loop, Edendale, Suthe Sikale, Mbhelembhele, Sinkwazi, Mathunga	erland, Sibhubhu, Mthomboth
	B.2 Pietermaritz,West Street Bus/TaxiStation,West,Burger,Edendale, Sutherland,Sibhubhu,Mthombothi,Sikale,Mbhelembhele,Sikwazi, Mathunga	
	B.3 Pietermaritz, West StreetBus/Taxi Station, West, Prince Alfred, Campdrift, Eden Mthombothi, Sikale, Mbhelembhele, Snkwazi, Mathunga	dale, Sutherland, Sibhubhu,



transport Department: Transport

Province of KwaZulu-Natal



LGKZNGXTR - NOV2016 Region: All

	Application Number: APP0039203	2)	Gazette Number:LGKZNGXTR - NOV2016			
3)	Applicant: CCZ MALIMELA	4)	Applicant Address:			
	ID NO. 5809270829087		PO BOX 57			
	Association: SWAYIMANA TAXI ASSOCIATION		WARTBURG			
			3233			
5)	Existing Licence Holder: SSC MALIMELA	6)	Existing Licence Holder Address:			
	ID NO. 5201205704082		PO BOX 57			
			WARTBURG			
			3233			
7)	Type of application: DECEASED TRANSFER	8)	Operating Licence Number:			
			LGKZN0403000681			
9)	Vehicle Type: NOT AVAILABLE	10)	1 x 15 (SEATED) + 0 (STANDING)			
11)	Region: UMGUNGUNDLOVU					
Ro	ute 1:-					
S٧	AYIMANE TO PIETERMARITZBURG					
Ou	tbound route:-					
Fro	om approved taxi rank at Swayimane into P423,	left	into R614, left into R33 into Greytown Rd, into			
Ch	urch Street, turn right into Retief St, right into B	erg	St to Church St Rank No.5.			
Inbound route:-						
		ch S	t, into Grevtown Rd, into R33 right into R614			
From Church St Rank No 5 into East St, into Church St, into Greytown Rd, into R33 right into R614 into P423 to approved taxi rank at Swayimane.						
Route 2:-						
WA	ARTBURG TO DALTON					
Ou	tbound route:-					
From approved taxi rank in Wartburg into Mill Rd, right into R 614, left into D681 into Noodsburg Rd						
left into Dalton to approved taxi rank at Dalton.						
Inbound route:-						
From approved taxi rank at Dalton, into Noodsburg Rd into D681into R614 into Mill Rd to approved						
taxi rank at Wartburg.						
Route 3:-						
WARTBURG TO GREYTOWN						
Outbound route:-						
From approved taxi rank in Wartburg into Mill Rd, right into R614, right into Noodsburg Rd, left into						
Khamanzi Rd, right into R33, right onto Sergeant St, to approved taxi rank in Greytown.						
Inbound route:-						
From approved taxi rank in Greytown, into Sergeant St into R 33 into Khamanzi Rd, into Noodsburg						
Rd, into D681, into R614, into Mill Rd to approved taxi rank in Wartburg.						



transport Department: Transport

Province of KwaZulu-Natal



LGKZNGXTR - NOV2016 Region: All

-	Application Number: APP0039203	2)	Gazette Number:LGKZNGXTR - NOV2016			
3)	Applicant: CCZ MALIMELA	4)	Applicant Address:			
	ID NO. 5809270829087		PO BOX 57			
	Association: SWAYIMANA TAXI ASSOCIATION		WARTBURG			
			3233			
5)	Existing Licence Holder: SSC MALIMELA	6)	Existing Licence Holder Address:			
	ID NO. 5201205704082		PO BOX 57			
			WARTBURG			
		•	3233			
7)	Type of application: DECEASED TRANSFER	8)	Operating Licence Number:			
		4.00	LGKZN0403000683			
	Vehicle Type: NOT AVAILABLE	10)	1 x 15 (SEATED) + 0 (STANDING)			
	Region: UMGUNGUNDLOVU					
-	AYIMANE TO PIETERMARITZBURG					
	tbound route:-	l e ff	into DC14 Joff into D22 into Croutours Dd into			
	om approved taxi rank at Swayimane into P423,					
Church Street, turn right into Retief St, right into Berg St to Church St Rank No.5.						
	ound route:-					
	om Church St Rank No 5 into East St, into Chur	ch S	St, into Greytown Rd, into R33 right into R614			
into	into P423 to approved taxi rank at Swayimane.					
Route 2:-						
	ARTBURG TO DALTON					
	tbound route:-					
		riah	t into P 614, loft into D681 into Noodsburg Pd			
From approved taxi rank in Wartburg into Mill Rd, right into R 614, left into D681 into Noodsburg Rd						
left into Dalton to approved taxi rank at Dalton.						
Inbound route:-						
From approved taxi rank at Dalton, into Noodsburg Rd into D681into R614 into Mill Rd to approved						
taxi rank at Wartburg.						
Route 3:-						
WARTBURG TO GREYTOWN						
Outbound route:-						
From approved taxi rank in Wartburg into Mill Rd, right into R614, right into Noodsburg Rd, left into						
Khamanzi Rd, right into R33, right onto Sergeant St, to approved taxi rank in Greytown.						
	Inbound route:-					
From approved taxi rank in Greytown, into Sergeant St into R 33 into Khamanzi Rd, into Noodsburg						
Rd, into D681, into R614, into Mill Rd to approved taxi rank in Wartburg.						

This gazette is also available free online at www.gpwonline.co.za

Printed by and obtainable from the Government Printer, Bosman Street, Private Bag X85, Pretoria, 0001. Contact Centre Tel: 012-748 6200. eMail: info.egazette@gpw.gov.za Publications: Tel: (012) 748 6053, 748 6061, 748 6065