

KwaZulu-Natal Province KwaZulu-Natal Provinsie

ISIFUNDAZWE SAKWAZULU-NATALI

# Provincial Gazette • Provinsiale Koerant • Igazethi Yesifundazwe


(Registered at the post office as a newspaper) • (As 'n nuusblad by die poskantoor geregistreer) (Irejistiwee njengephephandaba eposihhovisi)

## PIETERMARITZBURG

Vol. 11

6 APRIL 2017 6 APRIL 2017 6 KUMBASA 2017 No. 1809

PART 1 OF 3



## **IMPORTANT NOTICE:**

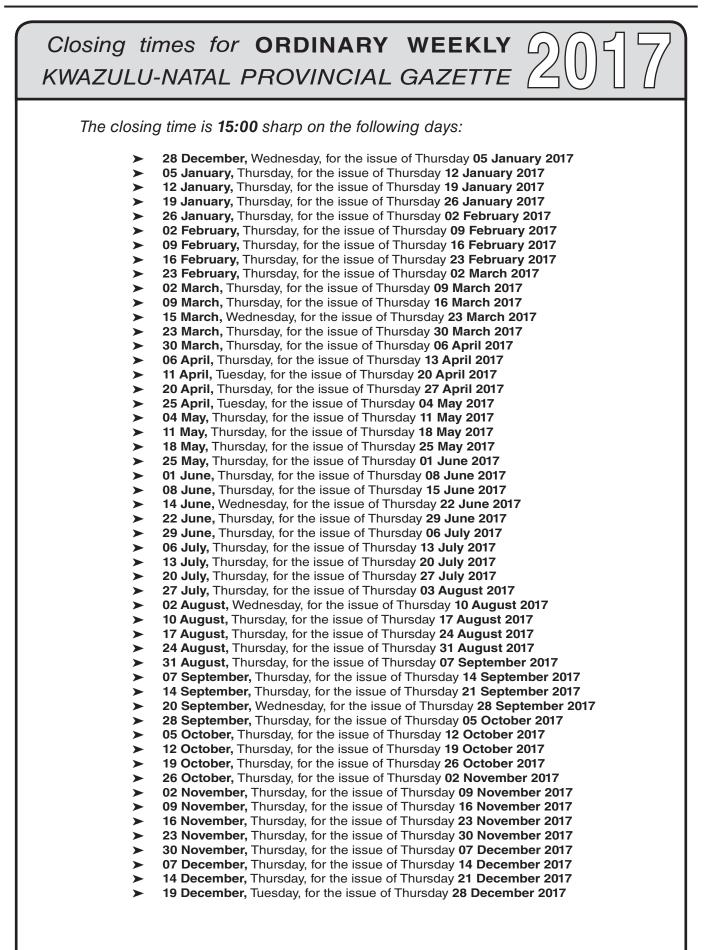
The Government Printing Works will not be held responsible for any errors that might occur due to the submission of incomplete / incorrect / illegible copy.

NO FUTURE QUERIES WILL BE HANDLED IN CONNECTION WITH THE ABOVE.

## CONTENTS

		Gazette	Page
		No.	No.
	<b>GENERAL NOTICES • ALGEMENE KENNISGEWINGS</b>		
10	KZN Gaming and Betting Act (8/2010): Acquisition of Financial Interest and Amendment of Shareholding Structures of Licensees	1809	11
10	KZN Gaming en Regulasies Weddery (8/2010): Finansiële belangstelling in 'n lisensie te verkry	1809	13
	<b>PROVINCIAL NOTICES • PROVINSIALE KENNISGEWINGS</b>		
37	Local Government: Municipal Structures Act, 1998: By-election at the Nquthu Municipality	1809	16
37	Plaaslike Regering: Munisipale Strukture, 1998: Tussenverkiesing by die Nquthu Munisipaliteit	1809	17
16	Road Carrier Permit: KwaZulu-Natal	1809	18
	MUNICIPAL NOTICES • MUNISIPALE KENNISGEWINGS		
33	Municipal Property Rates Act (6/2004): Public notice to all property owners calling for inspection of New Gene Valuation Roll effective 1 July 2017	eral 1809	289

No. 1809 3



## LIST OF TARIFF RATES FOR PUBLICATION OF NOTICES COMMENCEMENT: 1 APRIL 2016

## NATIONAL AND PROVINCIAL

Notice sizes for National, Provincial & Tender gazettes 1/4, 2/4, 3/4, 4/4 per page. Notices submitted will be charged at R1000 per full page, pro-rated based on the above categories.

Pricing for National, Provincial - Variable Priced Notices					
Notice Type	Page Space	New Price (R)			
Ordinary National, Provincial	1/4 - Quarter Page	250.00			
Ordinary National, Provincial	2/4 - Half Page	500.00			
Ordinary National, Provincial	3/4 - Three Quarter Page	750.00			
Ordinary National, Provincial	4/4 - Full Page	1000.00			

## **EXTRA-ORDINARY**

All Extra-ordinary National and Provincial gazette notices are non-standard notices and attract a variable price based on the number of pages submitted.

The pricing structure for National and Provincial notices which are submitted as **Extra ordinary submissions** will be charged at **R3000** per page.

The **Government Printing Works** (**GPW**) has established rules for submitting notices in line with its electronic notice processing system, which requires the use of electronic *Adobe* Forms. Please ensure that you adhere to these guidelines when completing and submitting your notice submission.

## **CLOSING TIMES FOR ACCEPTANCE OF NOTICES**

- 1. The *Government Gazette* and *Government Tender Bulletin* are weekly publications that are published on Fridays and the closing time for the acceptance of notices is strictly applied according to the scheduled time for each gazette.
- 2. Please refer to the Submission Notice Deadline schedule in the table below. This schedule is also published online on the Government Printing works website <u>www.gpwonline.co.za</u>

All re-submissions will be subject to the standard cut-off times. **All notices received after the closing time will be rejected**.

Government Gazette Type	Publication Frequency	Publication Date	Submission Deadline	Cancellations Deadline
National Gazette	Weekly	Friday	Friday 15h00 for next Friday	Tuesday, 12h00 - 3 days prior to publication
Regulation Gazette	Weekly	Friday	Friday 15h00, to be published the following Friday	Tuesday, 12h00 - 3 days prior to publication
Petrol Price Gazette	As required	First Wednesday of the month	One week before publication	3 days prior to publication
Road Carrier Permits	Weekly	Friday	Thursday 15h00, to be published the following Friday	3 days prior to publication
Unclaimed Monies (justice, labour or lawyers)	January / As required 2 per year	Any	15 January / As required	3 days prior to publication
Parliament (acts, white paper, green paper)	As required	Any		3 days prior to publication
Manuals	As required	Any	None	None
State of Budget (National Treasury)	Monthly	Any	7 days prior to publication	3 days prior to publication
Legal Gazettes A, B and C	Weekly	Friday	One week before publication	Tuesday, 12h00 - 3 days prior to publication
Tender Bulletin	Weekly	Friday	Friday 15h00 for next Friday	Tuesday, 12h00 - 3 days prior to publication
Gauteng	Weekly	Wednesday	Two weeks before publication	3 days after submission deadline
Eastern Cape	Weekly	Monday	One week before publication	3 days prior to publication
Northern Cape	Weekly	Monday	One week before publication	3 days prior to publication
North West	Weekly	Tuesday	One week before publication	3 days prior to publication
KwaZulu-Natal	Weekly	Thursday	One week before publication	3 days prior to publication
Limpopo	Weekly	Friday	One week before publication	3 days prior to publication
Mpumalanga	Weekly	Friday	One week before publication	3 days prior to publication
Gauteng Liquor License Gazette	Monthly	Wednesday before the First Friday of the month	Two weeks before publication	3 days after submission deadline
Northern Cape Liquor License Gazette	Monthly	First Friday of the month	Two weeks before publication	3 days after submission deadline
National Liquor License Gazette	Monthly	First Friday of the month	Two weeks before publication	3 days after submission deadline
Mpumalanga Liquor License Gazette	2 per month	Second & Fourth Friday	One week before	3 days prior to publication

### EXTRAORDINARY GAZETTES

3. *Extraordinary Gazettes* can have only one publication date. If multiple publications of an *Extraordinary Gazette* are required, a separate Z95/Z95Prov *Adobe* Forms for each publication date must be submitted.

## **NOTICE SUBMISSION PROCESS**

- 4. Download the latest *Adobe* form, for the relevant notice to be placed, from the **Government Printing Works** website <u>www.gpwonline.co.za</u>.
- 5. The *Adobe* form needs to be completed electronically using *Adobe Acrobat / Acrobat Reader*. Only electronically completed *Adobe* forms will be accepted. No printed, handwritten and/or scanned *Adobe* forms will be accepted.
- 6. The completed electronic *Adobe* form has to be submitted via email to <u>submit.egazette@gpw.gov.za</u>. The form needs to be submitted in its original electronic *Adobe* format to enable the system to extract the completed information from the form for placement in the publication.
- 7. Every notice submitted **must** be accompanied by an official **GPW** quotation. This must be obtained from the *eGazette* Contact Centre.
- 8. Each notice submission should be sent as a single email. The email **must** contain **all documentation relating to a particular notice submission**.
  - 8.1. Each of the following documents must be attached to the email as a separate attachment:
    - 8.1.1. An electronically completed Adobe form, specific to the type of notice that is to be placed.
      - 8.1.1.1. For National *Government Gazette* or *Provincial Gazette* notices, the notices must be accompanied by an electronic Z95 or Z95Prov *Adobe* form
      - 8.1.1.2. The notice content (body copy) **MUST** be a separate attachment.
    - 8.1.2. A copy of the official **Government Printing Works** quotation you received for your notice . (*Please see Quotation section below for further details*)
    - 8.1.3. A valid and legible Proof of Payment / Purchase Order: **Government Printing Works** account customer must include a copy of their Purchase Order. **Non-Government Printing Works** account customer needs to submit the proof of payment for the notice
    - 8.1.4. Where separate notice content is applicable (Z95, Z95 Prov and TForm 3, it should **also** be attached as a separate attachment. (*Please see the Copy Section below, for the specifications*).
    - 8.1.5. Any additional notice information if applicable.
- 9. The electronic *Adobe* form will be taken as the primary source for the notice information to be published. Instructions that are on the email body or covering letter that contradicts the notice form content will not be considered. The information submitted on the electronic *Adobe* form will be published as-is.
- 10. To avoid duplicated publication of the same notice and double billing, Please submit your notice ONLY ONCE.
- 11. Notices brought to **GPW** by "walk-in" customers on electronic media can only be submitted in *Adobe* electronic form format. All "walk-in" customers with notices that are not on electronic *Adobe* forms will be routed to the Contact Centre where they will be assisted to complete the forms in the required format.
- 12. Should a customer submit a bulk submission of hard copy notices delivered by a messenger on behalf of any organisation e.g. newspaper publisher, the messenger will be referred back to the sender as the submission does not adhere to the submission rules.

## QUOTATIONS

- 13. Quotations are valid until the next tariff change.
  - 13.1. Take note: GPW's annual tariff increase takes place on 1 April therefore any quotations issued, accepted and submitted for publication up to 31 March will keep the old tariff. For notices to be published from 1 April, a quotation must be obtained from GPW with the new tariffs. Where a tariff increase is implemented during the year, GPW endeavours to provide customers with 30 days' notice of such changes.
- 14. Each quotation has a unique number.
- 15. Form Content notices must be emailed to the eGazette Contact Centre for a quotation.
  - 15.1. The *Adobe* form supplied is uploaded by the Contact Centre Agent and the system automatically calculates the cost of your notice based on the layout/format of the content supplied.
  - 15.2. It is critical that these *Adobe* Forms are completed correctly and adhere to the guidelines as stipulated by **GPW**.

## 16. APPLICABLE ONLY TO GPW ACCOUNT HOLDERS:

- 16.1. GPW Account Customers must provide a valid GPW account number to obtain a quotation.
- 16.2. Accounts for **GPW** account customers **must** be active with sufficient credit to transact with **GPW** to submit notices.
  - 16.2.1. If you are unsure about or need to resolve the status of your account, please contact the GPW Finance Department prior to submitting your notices. (If the account status is not resolved prior to submission of your notice, the notice will be failed during the process).

### 17. APPLICABLE ONLY TO CASH CUSTOMERS:

- 17.1. Cash customers doing **bulk payments** must use a **single email address** in order to use the **same proof of payment** for submitting multiple notices.
- 18. The responsibility lies with you, the customer, to ensure that the payment made for your notice(s) to be published is sufficient to cover the cost of the notice(s).
- 19. Each quotation will be associated with one proof of payment / purchase order / cash receipt.
  - 19.1. This means that the quotation number can only be used once to make a payment.

## COPY (SEPARATE NOTICE CONTENT DOCUMENT)

- 20. Where the copy is part of a separate attachment document for Z95, Z95Prov and TForm03
  - 20.1. Copy of notices must be supplied in a separate document and may not constitute part of any covering letter, purchase order, proof of payment or other attached documents.

The content document should contain only one notice. (You may include the different translations of the same notice in the same document).

20.2. The notice should be set on an A4 page, with margins and fonts set as follows:

Page size = A4 Portrait with page margins: Top = 40mm, LH/RH = 16mm, Bottom = 40mm; Use font size: Arial or Helvetica 10pt with 11pt line spacing;

Page size = A4 Landscape with page margins: Top = 16mm, LH/RH = 40mm, Bottom = 16mm; Use font size: Arial or Helvetica 10pt with 11pt line spacing;

## CANCELLATIONS

- 21. Cancellation of notice submissions are accepted by GPW according to the deadlines stated in the table above in point 2. Non-compliance to these deadlines will result in your request being failed. Please pay special attention to the different deadlines for each gazette. Please note that any notices cancelled after the cancellation deadline will be published and charged at full cost.
- 22. Requests for cancellation must be sent by the original sender of the notice and must accompanied by the relevant notice reference number (N-) in the email body.

### **A**MENDMENTS TO NOTICES

23. With effect from 01 October 2015, **GPW** will not longer accept amendments to notices. The cancellation process will need to be followed according to the deadline and a new notice submitted thereafter for the next available publication date.

## REJECTIONS

- 24. All notices not meeting the submission rules will be rejected to the customer to be corrected and resubmitted. Assistance will be available through the Contact Centre should help be required when completing the forms. (012-748 6200 or email info.egazette@gpw.gov.za). Reasons for rejections include the following:
  - 24.1. Incorrectly completed forms and notices submitted in the wrong format, will be rejected.
  - 24.2. Any notice submissions not on the correct Adobe electronic form, will be rejected.
  - 24.3. Any notice submissions not accompanied by the proof of payment / purchase order will be rejected and the notice will not be processed.
  - 24.4. Any submissions or re-submissions that miss the submission cut-off times will be rejected to the customer. The Notice needs to be re-submitted with a new publication date.

#### **A**PPROVAL OF NOTICES

- 25. Any notices other than legal notices are subject to the approval of the Government Printer, who may refuse acceptance or further publication of any notice.
- 26. No amendments will be accepted in respect to separate notice content that was sent with a Z95 or Z95Prov notice submissions. The copy of notice in layout format (previously known as proof-out) is only provided where requested, for Advertiser to see the notice in final Gazette layout. Should they find that the information submitted was incorrect, they should request for a notice cancellation and resubmit the corrected notice, subject to standard submission deadlines. The cancellation is also subject to the stages in the publishing process, i.e. If cancellation is received when production (printing process) has commenced, then the notice cannot be cancelled.

## **GOVERNMENT PRINTER INDEMNIFIED AGAINST LIABILITY**

- 27. The Government Printer will assume no liability in respect of-
  - 27.1. any delay in the publication of a notice or publication of such notice on any date other than that stipulated by the advertiser;
  - 27.2. erroneous classification of a notice, or the placement of such notice in any section or under any heading other than the section or heading stipulated by the advertiser;
  - 27.3. any editing, revision, omission, typographical errors or errors resulting from faint or indistinct copy.

#### LIABILITY OF ADVERTISER

28. Advertisers will be held liable for any compensation and costs arising from any action which may be instituted against the Government Printer in consequence of the publication of any notice.

## **C**USTOMER INQUIRIES

Many of our customers request immediate feedback/confirmation of notice placement in the gazette from our Contact Centre once they have submitted their notice – While **GPW** deems it one of their highest priorities and responsibilities to provide customers with this requested feedback and the best service at all times, we are only able to do so once we have started processing your notice submission.

**GPW** has a 2-working day turnaround time for processing notices received according to the business rules and deadline submissions.

Please keep this in mind when making inquiries about your notice submission at the Contact Centre.

- 29. Requests for information, quotations and inquiries must be sent to the Contact Centre ONLY.
- 30. Requests for Quotations (RFQs) should be received by the Contact Centre at least **2 working days** before the submission deadline for that specific publication.

#### **PAYMENT OF COST**

- 31. The Request for Quotation for placement of the notice should be sent to the Gazette Contact Centre as indicated above, prior to submission of notice for advertising.
- 32. Payment should then be made, or Purchase Order prepared based on the received quotation, prior to the submission of the notice for advertising as these documents i.e. proof of payment or Purchase order will be required as part of the notice submission, as indicated earlier.
- 33. Every proof of payment must have a valid **GPW** quotation number as a reference on the proof of payment document.
- 34. Where there is any doubt about the cost of publication of a notice, and in the case of copy, an enquiry, accompanied by the relevant copy, should be addressed to the Gazette Contact Centre, **Government Printing Works**, Private Bag X85, Pretoria, 0001 email: <u>info.egazette@gpw.gov.za</u> before publication.
- 35. Overpayment resulting from miscalculation on the part of the advertiser of the cost of publication of a notice will not be refunded, unless the advertiser furnishes adequate reasons why such miscalculation occurred. In the event of underpayments, the difference will be recovered from the advertiser, and future notice(s) will not be published until such time as the full cost of such publication has been duly paid in cash or electronic funds transfer into the **Government Printing Works** banking account.
- 36. In the event of a notice being cancelled, a refund will be made only if no cost regarding the placing of the notice has been incurred by the **Government Printing Works**.
- 37. The **Government Printing Works** reserves the right to levy an additional charge in cases where notices, the cost of which has been calculated in accordance with the List of Fixed Tariff Rates, are subsequently found to be excessively lengthy or to contain overmuch or complicated tabulation.

## **PROOF OF PUBLICATION**

- 38. Copies of any of the *Government Gazette* or *Provincial Gazette* can be downloaded from the **Government Printing Works** website <u>www.gpwonline.co.za</u> free of charge, should a proof of publication be required.
- 39. Printed copies may be ordered from the Publications department at the ruling price. The **Government Printing Works** will assume no liability for any failure to post or for any delay in despatching of such *Government Gazette*(s).

## **GOVERNMENT PRINTING WORKS CONTACT INFORMATION**

Physical Address:	Postal Address:	GPW Banking Details:
Government Printing Works	Private Bag X85	Bank: ABSA Bosman Street
149 Bosman Street	Pretoria	Account No.: 405 7114 016
Pretoria	0001	Branch Code: 632-005
For Gazette and Notice submiss	ions: Gazette Submissions:	E-mail: submit.egazette@gpw.gov.za
For queries and quotations, con	tact: Gazette Contact Centre:	E-mail: info.egazette@gpw.gov.za
		Tel: 012-748 6200
Contact person for subscribers:	Mrs M. Toka:	E-mail: subscriptions@gpw.gov.za
		Tel: 012-748-6066 / 6060 / 6058
		Fax: 012-323-9574

## GENERAL NOTICES • ALGEMENE KENNISGEWINGS

### **NOTICE 10 OF 2017**



#### KWAZULU-NATAL GAMING AND BETTING BOARD

NOTICE OF APPLICATIONS RECEIVED FOR

#### 1. ACQUISITION OF FINANCIAL INTEREST AND AMENDMENT OF SHAREHOLDING STRUCTURES OF LICENSEES

In terms of Section 34 of the KZN Gaming and Betting Act, 2010 (Act No.8 of 2010) read with Regulation 14 of the Regulations published under the KZN Gaming and Betting Act, 2010 (Act No.8 of 2010, notice is hereby given of applications to acquire controlling financial interests and amend shareholding structures of licensees in terms of Section 54 of the said Act received from the applicants mentioned below:

APPLICANT	PERCENTAGE INTEREST SOUGHT	HOLDING COMPANY OF LICENSEE	LICENSEES
1. Goldrushgroup (Pty) Ltd: 66 Ontdekkers Road, Roodepoort, Gauteng Province	74%	BOSS Gaming & Entertainment KZN (Pty) Ltd: Office 6 Rydall Vale Park, 10 Rydall Vale Crescent, La Lucia Ridge, Durban	<ol> <li>Bingo Royale Hillcrest (Pty) Ltd t/a Bingo Royale Southway Mall: Shop 33 Southway Mall, Titren Road, Seaview Durban</li> <li>Silvercrest Bingo (Pty) Ltd: 6 Rydall Vale Park, 10 Rydall Vale Crescent, La Lucia Ridge, Durban</li> </ol>
2. RAC Investment Holdings (Pty) Ltd: 06 Floor Claremont Central, 08 Vineyard Road, Claremont, Western Cape Province	Additional 20.81%	Goldrushgroup (Pty) Ltd: 66 Ontdekkers Road, Roodepoort, Gauteng Province	<ol> <li>Vangitrax (Pty) Ltd, Ballito Junction Regional Mall, Ballito</li> <li>Zatopix (Pty) Ltd, Scottburgh Mall, Scottburgh</li> <li>Vitubyte (Pty) Ltd, 05 Purity Lane, Malvern</li> <li>Alexigenix (Pty) Ltd, 12 Tranquil Street, Chatsworth</li> <li>Emikamark (Pty) Ltd, The Bay Centre, Richards Bay</li> <li>Chestnuthill Investments 61 (Pty) Ltd, 91 Parthenon Street, Phoenix</li> <li>Lonitype (Pty) Ltd, 112 Harding Street, Estcourt</li> <li>Toripath (Pty) Ltd, MAD 4 Street, Madadeni, Newcastle</li> <li>Toritime (Pty) Ltd, Roode poort, Gauteng Province</li> <li>Toripax (Pty) Ltd, 21 Robinson Street, Port Shepstone</li> </ol>

#### 2. Public inspection of applications

The above mentioned applications will, subject to any ruling by the Board to the contrary in accordance with the provisions of section 34 of the KwaZulu-Natal Gaming and Betting Act, 2010 (Act No. 08 of 2010), be open for public inspection at the offices of the Board at the address mentioned below for the period from **06 April 2017 to 18 May 2017**.

The KZN Gaming & Betting Board Ground Floor (South Tower) Room G135 Natalia Building 330 Langalibalele Street PIETERMARITZBURG, 3201

#### 3. Invitation to lodge representations

Interested persons are hereby invited to lodge any representations in respect of the application by no later than **16:00** on **18 May 2017.** Representations should be in writing and must contain at least the following information:

- (a) (b) The name of the applicant to whom the representations relate
- The ground(s) on which representations are made.
- (C) The name, address and telephone number of the person submitting the representations.
- (d) An indication as to whether or not the person making the representations wishes
  - to make oral representations when the Board hears the application.

Any representations that do not contain all of the information referred to in paragraph 3 above, will be deemed not to have been lodged with the Board and will not be considered by the Board. Representations should be addressed to:

> The Chief Executive Officer KwaZulu-Natal Gaming and Betting Board Private Bag X9102 PIETERMÄRITZBURG 3200

or faxed to: (033) 3427853.

#### **KENNISGEWING 10 VAN 2017**



#### KWAZULU-NATAL DOBBELARY EN WEDDERY RAAD

#### **KENNISGEWING VAN AANSOEKE ONTVANG OM**

#### 1. FINANSIELE BELANGSTELLING IN 'N LISENSIE TE VERKRY

In terme van Artikel 34 van die KZN op Dobbelary en Weddery, 2010 (Wet No.8 van 2010) saamgelees met Regulasie 14 van die regulasies gepubliseer onder die KZN Gaming en Regulasies Weddery, 2010 (Wet No.8 van 2010, word hiermee kennis gegee van 'n aansoek ontvang om die finansiële belange, wat sal die aandeelhouding struktuur verander, te verkry ingevolge Artikel 54 van die genoemde Wet van die aansoekers hieronder genoem:

APPLIKAANT	PERSENTASIE BELANG GEVRAAGDE	BEHEERMAATSKAPY VAN DIE LISENSIEHOUER	LISENSIEHOUER
1. Goldrushgroup (Pty) Ltd: 66 Ontdekkers Road, Roodepoort, Gauteng Province	74%	BOSS Gaming & Entertainment KZN (Pty) Ltd: Office 6 Rydall Vale Park, 10 Rydall Vale Crescent, La Lucia Ridge, Durban	<ol> <li>Bingo Royale Hillcrest (Pty) Ltd t/a Bingo Royale Southway Mall: Shop 33 Southway Mall, Titren Road, Seaview Durban</li> <li>Silvercrest Bingo (Pty) Ltd: 6 Rydall Vale Park, 10 Rydall Vale Crescent, La Lucia Ridge, Durban</li> </ol>
2. RAC Investment Holdings (Pty) Ltd: 06 Floor Claremont Central, 08 Vineyard Road, Claremont, Western Cape Province	Addisionele 20.81%	Goldrushgroup (Pty) Ltd: 66 Ontdekkers Road, Roodepoort, Gauteng Province	<ol> <li>Vangitrax (Pty) Ltd, Ballito Junction Regional Mall, Ballito</li> <li>Zatopix (Pty) Ltd, Scottburgh Mall, Scottburgh</li> <li>Vitubyte (Pty) Ltd, 05 Purity Lane, Malvern</li> <li>Alexigenix (Pty) Ltd, 12 Tranquil Street, Chatsworth</li> <li>Emikamark (Pty) Ltd, The Bay Centre, Richards Bay</li> <li>Chestnuthill Investments 61 (Pty) Ltd, 91 Parthenon Street, Phoenix</li> <li>Lonitype (Pty) Ltd, 112 Harding Street, Estcourt</li> <li>Toripath (Pty) Ltd, MAD 4 Street, Madadeni, Newcastle</li> <li>Toritime (Pty) Ltd, Roode poort, Gauteng Province</li> <li>Toripax (Pty) Ltd, 21 Robinson Street, Port Shepstone</li> </ol>

#### 2. Openbare inspeksie van aansoek

Die aansoek lê, behoudens enige teenstrydige reëling deur die raad in ooreenstemming met die bepalings van artikel 34 van die KwaZulu-Natal Dobbelary en Weddery Wet, 2010 (Wet No. 08 van 2010), vir openbare inspeksie ter insae by die kantoor van die Raad by die ondergemelde adres vir die tydperk van **06 Apriel 2017 tot 18 Mei 2017**.

KwaZulu-Natal Dobbelary en Weddery Raad Grondvloer (Suid Toring) Kamer G135 Natalia Gebou Langalibalele straat 330 Pietermaritzburg 3200

#### 3. Uitnodiging om vertoë te rig

Belanghebbende persone word hierby uitgenooi om enige vertoë ten opsigte van die aansoeker te rig teen nie later as **16:00** op **18 Mei 2017.** Vertoë moet skriftelik geskied en moet minstens die volgende inligting bevat:

- (a) Die naam van die aansoeker waarop die vertoë betrekking het;
- (b) Die grond(e) waarop die vertoë berus;
- (c) Die naam, adres en telefoonnommer van die persoon wat die vertoë rig en
- (d) 'n Aanduiding of die persoon wat die vertoë rig ook mondelikse vertoë wil rig, aldan nie, wanneer die raad die aansoek aanhoor.

Enige vertoë wat nie al die besonderhede bevat wat in paragraaf 3 vermeld word nie, sal geag word nie by die raad ingedien te wees nie en sal nie deur die raad oorweeg word nie.

Vertoë moet gerig word aan:

Die Hoof- Uitvoerende Beampte KwaZulu-Natal Dobbelary en Weddery Raad Private sak 9102 Pietermaritzburg 3200

Of per faks gestuur word na: (033) 342-7853



#### IBHODI YEZOKUGEMBULA YAKWAZULU-NATALI

#### ISAZISO NGEZICELO EZAMUKELIWE

#### 1. SOKUHLOMULA NGOKWEZIMALI KWIZINDAWO ZAMALAYISENSI OKUQHUBA IBHIZINISI LOKUGEMBULA

Ngokwesigaba 34 somthetho wezokuGembula waKwaZulu-Natali, (uMthetho No. 08 ka 2010 sifundwa nesigaba 14 soMthethonqubo ngaphansi koMthetho wezokuGembula waKwaZulu-Natali, (uMthetho No. 08 ka 2010), ngalokhu lapha kunikezwa isaziso ngezicelo ngaphansi kwesigaba 54 somthetho obalulwe ngenhla selungelo lokulawula noma lokuhlomula ngokwezimali okushintsha isimo sohlaka lobunini bamasheya kwizindawo zokuqhuba ibhizinisi lokugembula. Ngenzansi igama lomfakisicelo:

UMFAKISICELO	ISILINGANISO SOMHLOMULO	OWENGAMELE UMNINI WELAYISENSI	UMNIKAZI WELAYISENSI
1. Goldrushgroup (Pty) Ltd: 66 Ontdekkers Road, Roodepoort, Gauteng Province	74%	BOSS Gaming & Entertainment KZN (Pty) Ltd: Office 6 Rydall Vale Park, 10 Rydall Vale Crescent, La Lucia Ridge, Durban	<ol> <li>Bingo Royale Hillcrest (Pty) Ltd t/a Bingo Royale Southway Mall: Shop 33 Southway Mall, Titren Road, Seaview Durban</li> <li>Silvercrest Bingo (Pty) Ltd: 6 Rydall Vale Park, 10 Rydall Vale Crescent, La Lucia Ridge, Durban</li> </ol>
2. RAC Investment Holdings (Pty) Ltd: 06 Floor Claremont Central, 08 Vineyard Road, Claremont, Western Cape Province	20.81% owengeziwe	Goldrushgroup (Pty) Ltd: 66 Ontdekkers Road, Roodepoort, Gauteng Province	<ol> <li>Vangitrax (Pty) Ltd, Ballito Junction Regional Mall, Ballito</li> <li>Zatopix (Pty) Ltd, Scottburgh Mall, Scottburgh</li> <li>Vitubyte (Pty) Ltd,05 Purity Lane, Malvern</li> <li>Alexigenix (Pty) Ltd, 12 Tranquil Street, Chatsworth</li> <li>Emikamark (Pty) Ltd, The Bay Centre, Richards Bay</li> <li>Chestnuthill Investments 61 (Pty) Ltd, 91 Parthenon Street, Phoenix</li> <li>Lonitype (Pty) Ltd, 112 Harding Street, Estcourt</li> <li>Toripath (Pty) Ltd, Roode poort, Gauteng Province</li> <li>Toripax (Pty) Ltd, 21 Robinson Street, Port Shepstone</li> </ol>

#### 2. Ukuhlolwa kwezicelo ngumphakathi

Lezi zicelo ezibalulwe ngenhla, kuye ngokuhambisana nanoma yisiphi isinqumo seBhodi esiphikisayo ngokwezinhlinzeko zesigaba 34 soMthetho wezokuGembula waKwaZulu-Natali ka2010 (uMthetho No. 08 ka 2010), izicelo zizokwazi ukubonwa ngumphakathi emahhovisi eBhodi kuleli kheli elibhalwe ngezansi esikhathini esisukela kumhla zingu **06 kuMbasa 2017** kuya mhla zingu **18 kuNhlaba 2017**.

KwaZulu-Natal Gaming and Betting Board Ground Floor (South Tower) Room G135 Natalia Building 330 Longalibalele Street PIETERMARITZBURG 3201

#### 4. Isimemo sokwenza izethulo

Abantu abanentshisekelo bayamenywa ukuba benze izethulo lungakadluli mhla zinga **18 kuNhlaba 2017** ngaphambi **kwehora lesine ntambama**. Izethulo kufanele zibhalwe futhi zibe nalemininingwane elandelayo:

- (a) Igama lomfakisicelo izethulo eziqondene naye;
- (b) Izizathu izethulo ezenziwa ngaphansi kwazo;
- (c) Igama, ikheli kanye nenombolo yocingo yomuntu oletha izethulo; kanye;
- (d) Nokubalula ukuthi umuntu owenza izethulo ufisa ukwenza izethulo ngomlomo uma iBhodi isilalela isicelo.

Noma iziphi izethulo ezingaluqukethe lonke lolu lwazi olubalulwe endimeni 3 ngenhla zizothathwa ngokuthi azikaze zethulwe kwiBhodi futhi iBhodi angeke izicubungule.

#### Izethulo kufanele zithunyelwe ku:

The Chief Executive Officer KwaZulu-Natal Gaming and Betting Board Private Bag X9102 PIETERMARITZBURG 3200 noma zithunyelwe ngesikhahlamezi kule nombolo: (033) 3427853

## PROVINCIAL NOTICES • PROVINSIALE KENNISGEWINGS

#### **PROVINCIAL NOTICE 37 OF 2017**

#### DEPARTMENT OF CO-OPERATIVE GOVERNANCE AND TRADITIONAL AFFAIRS

## NOTICE IN TERMS OF SECTION 25(4) OF THE LOCAL GOVERNMENT: MUNICIPAL STRUCTURES ACT, 1998: BY-ELECTION AT THE NQUTHU MUNICIPALITY

I, Nomusa Dube-Ncube, Member of the KwaZulu-Natal Executive Council responsible for Local Government and Traditional Affairs, after consultation with the Electoral Commission, hereby give notice under powers vested in me by section 25(4) of the Local Government: Municipal Structures Act, 1998 (Act No. 117 of 1998), that I have called a byelection at the Nquthu Municipality as a result of the dissolution of the Nquthu Municipal Council by the Executive Council of the Province of KwaZulu-Natal, in terms of section 139(1)(c) of the Constitution of the Republic of South Africa, 1996, and that I have set 24 May 2017 as the date for the said by-election.

Given under my Hand at Durban on this 15<sup>th</sup> day of March, Two thousand and Seventeen.

#### MS N DUBE-NCUBE, MPL

Member of the Executive Council of the Province of KwaZulu-Natal responsible for Local Government

#### **PROVINSIALE KENNISGEWING 37 VAN 2017**

#### DEPARTEMENT VAN SAMEWERKENDE REGERING EN TRADISIONELE SAKE

## KENNISGEWING INGEVOLGE ARTIKEL 25(4) VAN DIE WET OP PLAASLIKE REGERING: MUNISIPALE STRUKTURE, 1998: TUSSENVERKIESING BY DIE NQUTHU MUNISIPALITEIT

Ek, Nomusa Dube-Ncube, Lid van die Uitvoerende Raad van KwaZulu-Natal verantwoordelik vir Plaaslike Regering en Tradisionele Sake, na oorlegpleging met die Verkiesingskommissie, gee hiermee kragtens die bevoegdheid aan my verleen deur artikel 25(4) van die Wet op Plaaslike Regering: Munisipale Strukture, 1998 (Wet No. 117 van 1998), kennis dat ek 'n tussenverkiesing by die Nquthu Munisipaliteit geroep het na aanleiding van die ontbinding van die Nquthu Munisipale Raad deur die Uitvoerende Raad van die Provinsie van KwaZulu-Natal, ingevolge artikel 139(1) van die Grondwet van die Republiek van Suid-Afrika, 1996, en dat ek 24 Mei 2017 vasgestel het as die datum vir die vermelde tussenverkiesing.

Gegee onder my Hand te Durban op hierdie 15de dag van Maart, Tweeduisend-en-seventien.

#### ME N DUBE-NCUBE, LUR

Lid van die Uitvoerende Raad van die Provinsie van KwaZulu-Natal verantwoordelik vir Plaaslike Regering

#### UMNYANGO WEZOKUBUSA NGOKUBAMBISANA NEZOMDABU

## ISAZISO NGOKWESIGABA 25(4) SOMTHETHO WEZINHLAKA ZOMASIPALA WOHULUMENI BASEKHAYA, 1998: UKHETHO LOKUCHIBIYELA KUMASIPALA WASENQUTHU

Mina, Nomusa Dube-Ncube, iLungu loMkhandlu oPhethe KwaZulu-Natali elibhekele ezoHulumeni baseKhaya nezoMdabu, ngemuva kokubonisana neKhomishana yoKhetho, ngalokhu ngikhipha isaziso ngokwamandla engiwanikezwe isigaba 25(4) soMthetho weziNhlaka zoMasipala woHulumeni baseKhaya, 1998 (uMthetho No. 117 ka 1998), sokuthi kuzoba nokhetho lokuchibiyela kuMasipala waseNquthu ngenxa yokuhlakazwa koMkhandlu kaMasipala waseNquthu uMkhandlu oPhethe esiFundazweni saKwaZulu-Natali, ngokwesigaba 139(1)(c) soMthethosisekelo weRiphabhulikhi yaseNingizimu Afrika 1996, futhi nginquma umhla zingama-24 kuNhlaba 2017 njengosuku okuyobanjwa ngalo lolu khetho lokuchibiyela.

Sikhishwe ngaphansi kweSandla sami eThekwini ngalolu suku mhla ziyi-15 kuNdasa, oNyakeni weziNkulungwane eziMbili neShumi nesiKhombisa.

#### NKK. N DUBE-NCUBE

iLungu loMkhandlu oPhethe esiFundazweni saKwaZulu-Natali elibhekele ezoHulumeni baseKhaya

		<b>transport</b> Department: Transport <b>Province of KwaZulu-Natal</b>			GAZETTE LGKZNG63-2017- MAR REGION: ALL
1)	Application N	umber: APP0083524	2)	Gazette Number: LGK	ZNG63-2017-MAR
3)	Applicant: AT ID NO. 560329 Association:		4)	Applicant Address: P.O BOX 14866 MADADENI 2951	
5)	Existing Lice ID NO. NOT A	nce Holder: NOT APPLICABLE PPLICABLE	6)	Existing Licence Hold NOT APPLICABLE	ler Address:
7)	Type of appli	cation: NEW OPERATING LICENCE	8)	Operating Licence Nu	Imber: NOTAVAILABLE
9)	Vehicle Type:	MINIBUS	10)	1 X 9 (SEATED) + 0 (S	TANDING)
11)	Region: AMA	JUBA			
12.1	RIGHT TO RIGHT TO NO: R1080 TO THE M CHILD AT AND PICK FOR 3.5KM TURN LEF PROCEED AREA. AT	USE NOUSE NO: 8125 SECTION 5 AT 05H4 PICK UP 1ST CHILD AT NO: 2275 MEISIES PICK UP 2ND CHILD AT NO: R1066 SECTIO SECTION 7. TAKE A BEND AND PICK UP AIN ROAD AND TURN RIGHT TO PICK UP 3 NO: R 958 SECTION 7 SAME STREET. PRO THE LAST CHILD AT NO: 936 ON THE LEF & TURN LEFT TO JOIN SHOPRITE- HOSPIT T TO DROP 4 CHILDREN AT SIPHENI SEN WITH ROAD, TURN RIGHT TO 4 CHILDRE 14HOO PICK CHILDREN AT VUMELANI PI REN AT SIPHENI SENIOR PRIMARY SCHO	KRAA ON 7. 1 Chi 3 Chil Oceel T Sidi Tal RC Ior P N AT RIMAF	L, PROCEED WITH RO, THEN TURN LEFT TO I LD AT NO: R817 SECTI DREN AT NO: R963 SE WITH THE ROAD BAC FOF THE ROAD. PROCE DAD, PROCEED WITH T RIMARY SCHOOL DRO /UMELANI PRIMARY SI RY SCHOOL, BACK THE	AD FOR 0,5 KM TURN PICK UP 2 CHILDREN AT ON 7 THEN DRIVE BACK CTION 7 AND PICK UP 1 KK TO THE MAIN ROAD CEED WITH THE ROAD CHE ROAD FOR 4 KM, P OFF AREA AND CHOOL DROP OFF SAME ROUTE TO PICK

			<b>transport</b> Department: Transport Province of KwaZulu-Natal			GAZETTE LGKZNG63-2017- MAR REGION: ALL
1)	Ар	plication N	Number: APP0085311	2)	Gazette Number: LG	KZNG63-2017-MAR
3)	ID As	<b>NO</b> . 49011	A MADLALA 85211088 ZAMOKUHLE TAXI ASSSOCIATION (PORT	4)	Applicant Address: 4 BLOCK C C35 SJ SMITH HOST KWAZULU NATAL 4001	EL
5)	Ex ID	isting Lice NO. NOT A	nce Holder: NOT APPLICABLE APPLICABLE	6)	Existing Licence Hol NOT APPLICABLE	der Address:
7)	Ту	pe of appli	ication: NEW OPERATING LICENCE	8)	Operating Licence N	umber: NOTAVAILABLE
9)	Ve	hicle Type	: MIDIBUS	10)	1 X 16 (SEATED) + 0	(STANDING)
11)	Re	gion: UGU	J-OGWINI			
12.1		UMKOMA BROOK S	EPSTONE ALONG RYDER STREET JOININ AS, AMANZIMTOTI JOINING JOURNEY RO/ TREET 61, AND RETURN TO PORT SHEPS EPSTONE TAXI RANK RYDER STREET.	AD TO	OFF LOAD ISIPHINGC	), REUNION, WEMA TO
12.2		4. PORT S	SHEPSTONE TO JOHANNESBURG.			
		WINKELS	EPSTONE TAXI RANK TO RYDER STREET PRUIT TO UMBUMBULU TO PIETERMARIT. ARROW ROAD, ANDERSON STREET TO W URN.	ZBURG	G TO N3 WEST JOHAN	INESBURG, INTO AND
12.3		PORT SH	EPSTONE TO MTATA			
		LOAD MT SHEPSTC	EPSTONE TAXI RANK TO MANDELA DRIVE AYLIFF, QUMBU, TSOLO, MT FREE TO UM DNE. OFF LOAD PADDOCK, MURCHISON, E DNE TAXI RANK.	TATA	TO MADERIA STREET	, AND RETURN TO PORT
12.4		2. PORT S	SHEPSTONE TO UMZINTO			
		ROAD TO	EPSTONE TAXI RANK ALONG RYDER STR UMZINTO TAXI RANK RETURN TO PORT S ENE DIRECT TO PORT SHEPSTONE TAXI I	SHEPS		

			<b>transport</b> Department: Transport Province of KwaZulu-Natal		GAZETTE LGKZNG63-2017- MAR REGION: ALL
1)	۸n	nlication	Number: APP0085674	2)	Gazette Number: LGKZNG63-2017-MAR
3)	Ap ID	• plicant: S/ NO. 56032	A HLATSHWAYO	2) 4)	Applicant Address: P O BOX 654 LADYSMITH KWAZULU-NATAL
					3370
5)			nce Holder: NOT APPLICABLE APPLICABLE	6)	Existing Licence Holder Address: NOT APPLICABLE
7)	Ту	pe of appli	ication: NEW OPERATING LICENCE	8)	Operating Licence Number: NOTAVAILABLE
9)	Ve	hicle Type	: MINIBUS	10)	1 X 13 (SEATED) + 0 (STANDING)
11)	Re	gion: UTH	UKELA		
12.1		WATERS	MEET TO LADYSMITH / LYELL STREET TAX	XI RAN	IK.
		INBOUND			
		GCABHAN PASSENG ALONG H STREET,	GERS AND PROCEED WITH WATERSMEET ARRISMITH ROAD, TURN LEFT INTO POR	i wate Roae T Roai Ong A	ERSMEET ROAD, TO PEACE TOWN, OFF LOAD D, TURN LEFT INTO R103 HARRISMITH ROAD, D, ALONG PORT ROAD TURN LEFT INTO KEATE LEXANDRA STREET, TURN RIGHT INTO LYELL
		OR.			
			ARRISMITH ROAD INTO KING STREET ALC YELL STREET, TURN RIGHT INTO LYELL S		
		OUTBOU	ND.		
		LYELL ST R103, TUF WATERSI	REET, TURN RIGHT INTO KING STREET, II RN RIGHT INTO WATERSMEET ROAD, PRO	NTO P	EN STREET, LEFT INTO LYELL STREET, ALONG ORT ROAD, INTO HARRISMITH ROAD, INTO ) TO PEACETOWN LOAD, PROCEED INTO D INTO GCABHANE OFF LOAD AND LOAD, TO
		OR.			
		LEFT INTO RIGHT W/ WATERSI	O KEAT STREET, TURN RIGHT INTO PORT ATERSMEET ROAD, PROCEED TO PEACE	ROAE TOWN	AD PASSENGERS INTO GCABHANE OFF LOAD

		<b>transport</b> Department: Transport <b>Province of KwaZulu-Natal</b>			GAZETTE LGKZNG63-2017- MAR REGION: ALL
1)	Application	Number: APP0085851	2)	Gazette Number: LG	KZNG63-2017-MAR
3)	ID NO. 8003	: UPPER HLABISA TAXI OWNERS	4)	Applicant Address: PO BOX 44 HLABISA 3937	
5)		ence Holder: NOT APPLICABLE APPLICABLE	6)	Existing Licence Hol NOT APPLICABLE	der Address:
7)	Type of app	lication: NEW OPERATING LICENCE	8)	Operating Licence N	umber: NOTAVAILABLE
9)	Vehicle Type	e: MINIBUS	10)	1 X 15 (SEATED) + 0	(STANDING)
11)	Region: UM	KHANYAKUDE			
12.1	FROM HI	. TAXI RANK TO MTUBATUBA LABISA TAXI RANK TURN RIGHT TO R618 F DSS HIGH WAY TO THE TAXI AT MTUBATU			ND TURN RIGHT ON TO
12.2	FROM HI AT NKOE DROP TH TURN RI	A TO EMPANGENI LABISA TO EMPANGENI TURN RIGHT ON T DIBE, TURN RIGHT ON TO N2, PROCEED S HE PASSENGERS THEN PROCEED WITH P GHT ON TO R102, PROCEED TURN TO TUR GHT LOAD AND RETURN.	TRAIGH 517 AN	IT, TURN RIGHT ON T D TURN RIGHT ON TO	O D249 TO ENSELENI N2, PROCEED AND
12.3	FROM HI N2 PROCE AND TUF PROCEE RETURN 3.2 FROM FROM HI RIGHT O MTHUNZ AND TUF	A TO DURBAN LABISA TO DURBAN, TURN ON TO R618, P CEED STRAIGHT AND TURN LEFT ON TO M D TURN LEFT ON TO UMGENI ROAD, PRO RN RIGHT ON TO WARWICK AVENUE, PRO D STRAIGHT TO JOIN UMGENI ROAD TO A M HLABISA TO DURBAN LABISA TO DURBAN LABISA TO DURBAN TURN RIGHT ON TO R N TO N2. PROCEED AND TURN RIGHT TO INI FILLING STATION, TURN RIGHT AND JO RN LEFT ON TO M4, PROCEED AS MENTIO ID RETURN.	14. PRC CEED / CEED / TAXI F R618. PI R102, F DIN N2	CEED AND TURN RIG AND TURN RIGHT ON AND TURN RIGHT ON RANK AT DURBAN STA ROCEED AND NKOBID PROCEED STRAIGHT A FREEWAY AT MTHUN	HT TO ARGYLE STREET. TO LEOPOLD STREET TO ALICE STREET, ATION, LOAD AND DE CROSSES AND TURN AND TURN LEFT AT ZINI PLAZA, PROCEED
12.4	FROM HL	A TO NONGOMA LABISA TO NONGOMA TURN LEFT ON TO I DAD AND RETURN.	P235? 2	PROCEED STRAIGH	T TO NONGOMA TAXI

		transport Department: Transport Province of KwaZulu-Natal	2)	GAZETTE LGKZNG63-2017- MAR REGION: ALL Gazette Number: LGKZNG63-2017-MAR
1) 3)	Applicant ID NO. 70	on Number: APP0085888 : BM DLAMINI 10106357082 on: HLUHLUWE L.AND L.DIST. TAXI OWNERS	2) 4)	Applicant Address: P O BOX 52 HLUHLUWE 3960
5)		icence Holder: NOT APPLICABLE IT APPLICABLE	6)	Existing Licence Holder Address: NOT APPLICABLE
7)	Type of a	oplication: NEW OPERATING LICENCE	8)	Operating Licence Number: NOTAVAILABLE
9)		/pe: MINIBUS	10)	1 X 13 (SEATED) + 0 (STANDING)
11)		MKHANYAKUDE		
12.1		ILUHLUWE TAXI RANK TO POINT WITHIN THE NG DOWN OF PASSENGERS EN ROUTE.	PRO\	/INCE OF KZN ONLY. NO PICKING UP OR
12.2	HLUHL	UWE TO MTUBATUBA.		
	FROM HLUHLUWE TOWN, TURN RIGHT INTO R22 ROAD, PASS MKONGE FARM, TURN LEFT ONTO N2 ROAD, PASS BUSHLANDS AREA, MFEKAYI, CHARTERS CREEK, SHIKISHELA AREA, TURN LEFT ONTO R618 ROAD TO MTUBATUBA TOWN TAXI RANK AND RETURN USING THE SAME ROUTE.			REEK, SHIKISHELA AREA, TURN LEFT ONTO
12.3	HLUHL	UWE TO EMPANGEN.		
	I FROM HLUHLUWE TURN RIGHT ONTO R22 ROAD PASS MKONGE FARM, TURN LEFT ONTO N2 ROAD PROCEED TO MTUBA, KWAMSANE, MFOLOZI, MBONAMBI AREA, TURN RIGHT ONTO D249 NSELENI ROAD, PROCEED ONTO D342 ROAD, RICHARDSBAY, TURN RIGHT ONTO N2 ROAD, PASS NSEZI RIVER, TURN RIGHT ONTO R102 ROAD, PASS EMPANGENI RAIL AND BACK.			
	HLUHLUWE - DURBAN. 2207TM2206LS10146451,KZNBRCEMP000054632 FROM HLUHLUWE TOWN, USING THE SAME ROUTE AS ABOVE ON N2 ROAD, PASS EMPANGENI RAIL, DLANGEZWA, ON R102 ROAD PASS MTHUNZINI TURN LEFT ONTO R66 ROAD, GINGINDLOVU PROCEED TO DOKODWENI, TURN RIGHT ONTO N2 ROAD, TURN LEFT TO TUGELA PLAZA AND RIGHT ONTO 258 ROAD MADADENI, PROCEED TO N2 ROAD, TURN RIGHT ONTO R74 ROAD, TURN RIGHT ONTO D233 ROAD, PROCEED ONTO R102 ROAD, PASS ESHAKA VILLAGE, PROCEED ONTO M4 ROAD BALLITO, PROCEED ONTO N2 ROAD, PASS M43 ROAD TONGAAT, TURN LEFT ONTO M41 ROAD, UMHLANGA ROCKS, RIGHT TO M17 ROAD BEREA CENTRE AND BACK. 2207TM22077Z10146452,KZNBRCEMP000056433			
	FROM	UWE TO MKUZE HLUHLUWE TOWN, TURN ONTO R22 ROAD, T SINGA, BAYALA, TURN RIGHT TO MKHUZE TA)		
	HLUHL	UWE - GAUTENG.		
	2207TM1205GJ10146453,KZNBRCEMP0000056434 FROM HLUHLUWE TOWN, TURN RIGHT ONTO R22 ROAD, TURN RIGHT ONTO N2 ROAD, PASS MKUZE, PONGOLA, PIET RETIEF, PROCEED ONTO R29 ROAD, PASS EMELO, BETHAL, KINROSS, LEANDRA, TURN LEFT ONTO R29 ROAD, TURN RIGHT ONTO N17 ROAD, PASS SPRINGS, BRAKPAN TOLL PLAZA, PROCEED AND PASS GERMISTON, TURN LEFT ONTO N3 ROAD, TURN LEFT ONTO N17 ROAD PASS CLEVELAND, TURN LEFT ONTO RISSIK STREET, TURN RIGHT ONTO DEVILLIERS STREET, LEFT ONTO WANDERERS STREET, ENTERING PARK CITY RANK AND RETURN.			
12.4				

	transport	GAZETTE
	Department: Transport	LGKZNG63-2017- MAR
1000	Province of KwaZulu-Natal	REGION: ALL
12.5	FROM HLUHLUWE TOWN, TURN ONTO R22 ROAD, TURN LEFT ONTO N2 ROAD MHLOSINGA, BAYALA, TURN RIGHT ONTO ROAD TO MKHUZE TAXI RAM	
12.6	FROM HLUHLUWE TOWN, TURN RIGHT ONTO R22 ROAD, TURN RIGHT ONTO PONGOLA, PIET RETIEF, PROCEED ONTO R29 ROAD, PASS EMELO, BETHAL, TURN LEFT ONTO R29 ROAD, TURN RIGHT ONTO N17 ROAD, PASS SPRINGS, PROCEED AND PASS GERMISTON, TURN LEFT ONTO N3 ROAD, TURN LEFT O CLEVELAND, TURN LEFT ONTO RISSIK STREET, TURN RIGHT ONTO DEVILLIE WANDERERS STREET, ENTERING PARK CITY RANK AND RETURN	KINROSS, LEANDRA, BRAKPAN TOLL PLAZA, NTO N17 ROAD PASS
12.7	NHLWATHI TO HLUHLUWE TAXI RANK.	
	FROM NHLWATHI CLINIC P451 ROAD PASS TEBHA, MATSHAMHLOPHE, KWES P475 PASS ZIBAYENI TRIBAL, NGODINI AREA AND PASS ZIFUNDENI MACABUZ NGANWINI ONTO R22 ROAD PASS SIMOLO AREA TREE LODGE UMZINENE RIV PROCEED AND PASS MKONGE FARM TO HLUHLUWE TAXI RANK AND RETUR	ZELA AND TURN LEFT AT
12.8	HLUHLUWE TAXI RANK TO HLABISA.	
	FROM HLUHLUWE TAXI RANK TURN RIGHT TO PROCEED TO R22 ROAD PASS CROSS N2 ROAD PASS TREE LODGE KWASIMOLO AND TURN RIGHT ONTO PA ZIEUNDENI SCHOOL NGOODINI AREA, EZIBAYENI TRIBAL, PASS KWESAMATH TURN LEFT ONTO P475 PASS NHLWATHI CLINIC, PROCEED AND PASS SOKES WELA RIVER AND INZIMANENI RIVER PROCEED PASS HLABISA HOSPITAL TO RETURN THE SAME ROUTE.	475 ROAD PASS IONGA, KWATEBA AND SIMBONE STORE CROSS
12.9	HLUHLUWE TAXI RANK TO NONGOMA TAXI RANK.	
	FROM HLUHLUWE TURN RIGHT TO R22 ROAD PASS MKONGE FARM AND CRO LODGE TURN RIGHT ONTO P475 ROAD PASS ZIFUNDENI NGODINI AREA ZIBA MTHWADLANA STORE, EVUKANE AREA CROSS IWELA RIVER AND PROCEED ROAD PASS MVULAZI AREA, BHEKUMTHETHWA, IMONA RIVER TO NONGOMA TO THE SAME ROUTE.	YENI TRIBAL, TURN RIGHT ONTO R618
12.10	HLUHLUWE TO MBAZWANE TAXI RANK.	
	FROM HLUHLUWE TAXI RANK TURN LEFT ONTO R22 ROAD PASS HLUHLUWE PROCEED ONTO R22 ROAD. PASS FALSE BAY, KWAKAAS, MDUKU, AND MNQ MKUZE RIVER PROCEED ONTO R22 ROAD TO MBAZWANE TAXI RANK AND R ROUTE.	OBOKAZI PASS LOWER
12.11	.MNQOBOKAZI TO HLUHLUWE TAXI RANK	
	FROM MNQOBOKAZI INTO R22 ROAD PASS KWAGIBA SCHOOL, EMADOLWEN MAKHASA TRIBAL, PROCEED AND PASS ISIBHIAYI RIVER, KWAKAAS FARM, FA TOWN AND RETURN TO THE SAME ROUTE.	
12.12	NOMPONDO TO HLUHLUWE TAXI RANK.	
	FROM NOMPONDO STORE ONTO D856 PASS NCEMANE TURN ONTO R22 ROA MAZINYWENI, KWABHEJANE, MGANWINI, KWASIMOLO AND CROSS UM ZINEN LODGE AND CROSS N2 ROAD MKONGE FARM TO HLUHLUWE AND RETURN T	E RIVER PASS TREE

		<b>transport</b> Department: Transport <b>Province of KwaZulu-Natal</b>		GAZETTE LGKZNG63-2017- MAR REGION: ALL
1)	Application	Number: APP0085966	2)	Gazette Number: LGKZNG63-2017-MAR
3)	Applicant: T ID NO. 7201	S QADI	4)	Applicant Address: PO BOX66174 MARGATE KZN KWA-ZULU NATAL 4278
5)		ence Holder: NOT APPLICABLE APPLICABLE	6)	Existing Licence Holder Address: NOT APPLICABLE
7)	Type of app	lication: NEW OPERATING LICENCE	8)	Operating Licence Number: NOTAVAILABLE
9)	Vehicle Typ		10)	1 X 14 (SEATED) + 0 (STANDING)
11)	Region: UG			
12.1	ALFORD SOUTHB EDWARE TRAFALO UP AND TURN OF	AVENUE 61 - TURN LEFT R61 TOLL ROAD,I HROOM,PICK UP AND DROP OFF SOUTHB D,PICK UP AND DROPOFF AT SAN LAMEER, GAR,PICK AND DROP OFF AT TRAFALGAR I	PROCI ROOM PROC PROCI E R620 RDS S	I,PROCEED ALONG R620 TOWARDS PORT EED ON THE R620 TOWARDS EED ON THE R620 TOWARDS MUNSTER,PICK 0 PICK UP AND DROP OFF AT IZINGOLWENI GAME ROUTE BACK TO MARGATE.
	ALONG E ROAD, E TOWARE LEFT D8 PROCEE EDWARE	BRAEMAR ROAD TOWARDS IZÍNGOLWENI, NKONENI STORE-DROP OFF AND PICK UP, DS NZIMANDE, PROCEED ALONG PASS EN 61 TO WOZA PROCEED TO BAMBULA TAXI D PAST TONGASI SCHOOL, TONGASI TAXI D TAXI RANK SAME ROUTE BACK.	TURN PROC FABEN RANK RANK	II SCHOOL, PROCEED SOMBISI STORE, TURN TONGAAT ROAD TOWARDS PORT EDWARD ABALUNA ROAD TURN RIGHT TOWARDS PORT
12.3	TOWARE NZIMAKV CENTRE OFF AT (		EACH LD MU ROAE RIGH	, TURN LEFT TOWARDS IZINGOLWENI, JNSTER ROAD – MUNSTER SHOPPING D PASS JERICO STORE, PICK UP AND DROP T D0861 - WOZA ROAD PROCEED STRAIGHT
12.4	SCHOOL MHLABU D203, TU ALFORD OPPOSIT	LUNGILE SCHOOL, THANDOKUHLE / SHAK/ IRN LEFT R61 TOWARDS MARGATE, TURN AVENUE, TURN LEFT IN MARINE DRIVE, TU FE ROUTE BACK.	G ZON A STO LEFT J JRN R	NE, TURN RIGHT D203 - BHODISA, STOP AT RE DROP OFF AND PICK UP PROCEED ALONG AT RAMSGATE TURN OFF, TURN RIGHT AT IGHT INTO EMOYENI TAXI RANK, RETURN
12.5	RAMSGA NO.1 PR AT GCILI AT SOUT ROAD, T	OCEED ON GRAVEL ROAD COME OUT AT E MA PHATHWA HIGH SCHOOL, TURN ON TH	SOU BUSHY IE R10 MSGA	THBROOM, TURN RIGHT INTO BUSHY VALE V VALE NO.3 D337 - MARINA BEACH, PICK UP 22MARINA BEACH, PICK AND DROP OFF ZONE ATE, TAKE RAMSGATE TURN OFF ON TOLL
12.6	TURN LE FASCAD RIGHT IN ROAD, P WILTON	ITO D1097,TURN LEFT INTO D1091 AT BUNG ICK UP AND DROP OFF AT THE STAR POIN ROAD - PROCEED LEFT STOP AT MBHELE ANKUTSHANE ROAD GRAVEL ,TURN AROL	AD - O/ GANI S TS RA STOP	ATSLANDS - TOWARDS GAMALAKHE, TURN STORE PROCEED STRAIGHT INTO GRAVEL NK, MVUTSHINI STOP - OFF AND PICK UP,

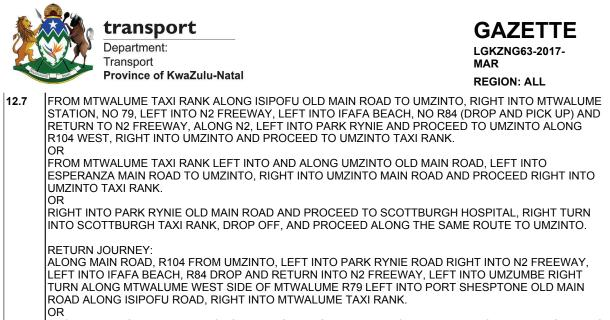
		<b>transport</b> Department: Transport Province of KwaZulu-Natal		GAZETTE LGKZNG63-2017- MAR REGION: ALL
12.7	FROM MA PROCEED STOPPING STOP - S1 RIGHT TC	) ALONG D1091 GRÁVEL RO 3 ZONE PROCEED ALONG T OP OFF AND PICK UP - DIP WARDS SUNDUZA ROAD PI	RIGHT GRAVEL ROAD D1091, STOP MO AD, DLAMINI STOP PICK AND DROP OF O LUDIMOLA CLINIC – PICK AND DROF TANK, TURN OFF TO SERVICE ROAD N ROCEED STRAIGHT WITH DINGSTONE SE THE SAME ROUTE BACK TO MARGA	FF,MTHOMBOTHI SCHOOL P OFF ZONE, LAMONG BIG NQMWEMABALA, TURN GRAVEL ROAD, TURN
12.8	SHELLEY UVONGO PROCEEE PICK UP A (OLD DRIV STOP ANI QUARRY RIGHT IN	BEACH, MANABA PICK UP ( BUS STOP UVONGO - MARI MARINE DRIVE R61 TOWA AND DROP OFF ZONE PROC /E-IN),PROCEED WITH MAR D DROP OFF AT PORT SHEF ROAD INTERSECTION, TURI MCARTHUR STREET, TURN	RINE DRIVE - R61, PROCEED WITH MA ON MARINE DRIVE - GOLDEN MOON, DI NE DRIVE PICKUP AND DROP OFF AT S RDS SHELLY BEACH, STOP AT ABRIE S EED WITH MARINE DRIVE, STOP AND I INE DRIVE-PICK UP AND DROP OFF AT STONE TECHNIKON PROCEED WITH T N LEFT IN BAZELY ROAD, TURN LEFT II RIGHT IN DENNIS SHEPSTONE, TURN ITO PORT SHEPSTONE TAXI RANK SAI	ROP OFF IN MARINE DRIVE - ST. MICHAEL-ON- SEA SPIES MARINE DRIVE AT PICK UP IN MARINE DRIVE OLD MCDONALDS FARM, THE R61 - TURN RIGHT AT N CONNER STREET, TURN LEFT IN RYDER STREET
12.9	-	MBANANI TAXI RANK TO PO DOWN OF PASSENGERS EN	INT WITHIN THE PROVINCE OF KZN OF I ROUTE.	NLY. NO PICKING UP OR

		<b>transport</b> Department: Transport Province of KwaZulu-Natal		GAZETTE LGKZNG63-2017- MAR REGION: ALL
1)	Application	Number: APP0085981	2)	Gazette Number: LGKZNG63-2017-MAR
3)	Applicant: M ID NO. 7105 Association		4)	Applicant Address: PO BOX 474 SHELLY BEACH KWAZULU-NATAL
5)		ence Holder: NOT APPLICABLE APPLICABLE	6)	4265 <b>Existing Licence Holder Address:</b> NOT APPLICABLE
7)	Type of appl	ication: NEW OPERATING LICENCE	8)	Operating Licence Number: NOTAVAILABLE
9)	Vehicle Type	e: MINIBUS	10)	1 X 15 (SEATED) + 0 (STANDING)
11)	Region: UGL	J-OGWINI		
12.1	GUGULE	THU TO PORTSHEPSTONE.		
	FARM. N BOTTLE S SETTLEM CHURCH HOTEL, T	LETHU D916, OKHALWENI, MADLALA, RAIL YANDEZULU RANK, KWANTAKA, BOMELA STORE, MDLUNGWANA, SANGWENI RANK IENT STORE, TURN LEFT IZOTSHA ROBOT , KZT, JOIN N2 MARBURG AND TURN RIGH URN LEFT ROBOTS AND RIGHT INTO POF ARE PICKING AND DROPPINGS).	CHUR , Bete (S, Zes (T Man	CH, FAITH CHURCH, KWATATA, NQOKO ENIA, SPORT GROUND, FLUSNER FARM ST, APOSTODEN, MEMEZI, NORWEGIAN NDELA DRIVE GATES, PORT NATAL, TAJ
	ALTERNA	ATIVE 1.		
	TURN LE MCHUNU PICKUPS	FT AT PLANGWENI, MATHANGE, MADLALA	a, Man Farm,	NYANDEZULU TAXI RANK, PROCEED WITH
	ALTERNA	ATIVE 2.		
	MAFU, N	01. THINGWANA BRIDGE, MADWALENI, MZ ENI, KWAMAFU NO.2, RAILWAY TRACKING	ZINDLE	
	ALTERNA	ATIVE 3.		
	KWANTA ROBOTS OSLO BE MCARTH	KA, BOMELA, KWATATA, ASSEMBLIES OF P55, FOSI, TURN LEFT MYOLA, DRIVE INN ACH 01, OLSO BEACH 02, DAWN VIEW, SH UR STREET REYNOLD STREET, DENNIS S ON MANDELA DRIVE INTO RIDER STREET	GOD, , MC D IIP WR HEPS	OONALD FARM, NASH GARAGE, BOBOYI RIVER,
12.2	MAPHUM BHULUN PROCEE PROCEE	IULO, NKOMO, DĹANGENI ESIKHALENI, NĎ GA, THAFENI KWAHLONGWA, BHEQU, BRI D TO PORT SHEPSTONE USING PARAGRA D TO PORT SHEPSTONE TURN RIGHT TO MBELE MKHIZE, MATOTO TURN AROUND	DGE, I DGE, I PH 01 KWAM	NSINGIZI SCHOOL D1055 BACK TO P55 DIRECT AND RETURN NYANDEZULU P55

		transport Department: Transport Province of KwaZulu-Nata	al	GAZETTE LGKZNG63-2017- MAR REGION: ALL
12.3	FARM, ST CROSS R UNION MO DROP OF	AND PIPE, MSIKABA A241 OBOTS P55, FOSI, SHELLY DTORS, ST MIKES DROP (	EZIMANGWENI, MAVUNDLA SCHOOL TURI 0, SANGWENI TAXI RANK, BETHANI SPORT 7 BEACH BUS STOP, TURN RIGHT AND JOII 0FF R620, UVONGO BUS STOP, DOUGLAS M MANABA, LUCKYS LOMAN, MIDAS, INTO M	GROUND, BUYANI, N R620. PICK & PAY, MITCHEL BIRD PARK
12.4	PICK UP, I		I LEFT TO ROAD D1014, MZOTHO PICK UP, HA RIVER BOUNDARY TURN AROUND TO I	
12.5	FAITH MIS SPORT GI APOSTOL	SSION, KWATATA, NQOKO ROUND, KLUSNER FARM S IDEN, MEMEZI, NORWEGI	JRN RIGHT INTO P55 INYANDEZULU KWAN BOTTLE STORE, MDLUNGWANA, SANGWE SETTLEMENT STORE, TURN LEFT IZOTSHA AN CHURCH, KZT JOIN N2 MARBURG AND EPSTONE TAXI RANK DIRECT AND RETURI	ENI, RANK, BETINIA, A ROBOTS, ZEST, TURN RIGHT INTO
12.6	CHURCH, BETINA S KWAFOSI UVONGO LUCKY LC SANDS, T	FAITH MISSION, KWATAT PORT GROUND, KLUSNEF , SOUTH COAST MALL, JO BUS STOP, DOUGLAS MIT DMATI, MIDAS, TURN LEFT URN RIGHT INTO UPLAND	CHU TURN RIGHT INTO P55 INYANDEZULU A, NQOKO BOTTLE STORE, MDLUNGWANA R FARM SETTLEMENT STORE, GO THROUG IN R620. SHELLY BEACH BUS STOP, UNIO CHEL, BIRD PARK DROP OFF, FEDERATED AT ROBOT INTO MARINE DRIVE, MARGAT ROAD AND TURN RIGHT INTO ERASMUS F RANK DIRECT AND RETURN USING THE S	A, SANGWENI RANK, SH IZOTSHA ROBOTS, N MOTORS, ST MITCHEL, D TIMBERS, MANABA, E HOTEL, MARGATE ROAD, SAPS, AND TURN

×		24	4					~ ·
ð			transport Department:					GAZETTE
2			Transport					LGKZNG63-2017- MAR
	AND CORNELLES	SUHE	Province of KwaZu	ılu-Natal				REGION: ALL
1)	Арр	lication N	lumber: APP008599	90		2)	Gazette Number: LG	KZNG63-2017-MAR
3)	ID N	<b>O</b> . 60010	N GUMEDE 40296081 MTWALUME TAXI A	ASSOCIATION		4)	Applicant Address: PO BOX 4 UMTWALUME KWAZULU-NATAL	
5)			nce Holder: NOT Al PPLICABLE	PPLICABLE		6)	4186 Existing Licence Ho NOT APPLICABLE	lder Address:
7)	Туре	e of appli	cation: NEW OPER	ATING LICENCI	E	8)	Operating Licence N	umber: NOTAVAILABLE
9)	Vehi	icle Type	MINIBUS			10)	1 X 12 (SEATED) + 0	(STANDING)
11)	Reg	ion: UGU	-OGWINI					
12.1	FLSSA -( AN	EFT INTC HEPSTO TREET A VENUE A OR- LONG OI IELSON M	) HIBBERDENE SP/ NE OLD MAIN ROA LONG LEFT TURN ALONG RIGHT TUR LD MAIN ROAD, RIO MANDELA AVENUE	AR TAXI RANK I D ALONG RIGH INTO REYNOLI N INTO PORT S GHT TURN INTO ALONG RIGHT	DROP AN IT TURN D STREE SHEPSTO D ANGLIC TURN IN	ND PIC INTO I T ALO DNE TA DNE TA	K UP THEN TURN LE BAISLY STREET RIGH NG LEFT TURN INTO	IT TURN INTO CONNOR NELSON MANDELA LEFT TURN INTO KI RANK OR ALONG
12.2	2 F NTU U - ( F EII I I I I I I I I I I I I I I I I I I	ROM MT IO.79, LEF O N2 FRI JMZINTO, OR- SPERAN NTO UMZ OSPITAL OROP OFI RETURN & LONG LE RIGHT TU RIGHT TU OR- RETURN F	WALUME ALONG C T TURN INTO N2 F EEWAY ALONG LEF RIGHT TURN INTC WALUME TAXI RAN ZA MAIN ROAD TO INTO TAXI RANK C . RIGHT TURN INTC F OR ALONG PENN IOURNEY AIN ROAD UMZINTC FT TURN INTO IFA RN ALONG MTWALUI	ALD MAIN ROAE REEWAY LEFT T TURN INTO F UMZINTO ALC UMZINTO ALC R RIGHT TURN SCOTTBURG INGTON DROP D LEFT TURN II FA BEACH 84 E UME 79 LEFT T ME TAXI RANK.	D UMZINT TURN IN PARK RY NG LEFT NG RIGH I INTO PAR H HOSPIT OFF REI NTO PAR DROP BA TURN INT	ZINTO TURI TURI TURI TURI TURI TURI TURI TURI	HT TURN INTO MTW, AFA BEACH NO.84 DF MZINTO 104 ALONG V N INTO UMZINTO TAX OLD MAIN ROAD ALC D UMZINTO MAIN ROAD YNIE OLD MAIN ROAD GHT TURN INTO SCC W STATION BACK TC W STATION BACK TC IIE ROAD RIGHT TUR TO N2 FREEWAY LEF RT SHEPSTONE OLD	ALUME STATION ROP AND PICK UP BACK WEST OF PARK RYNIE TO I RANK. ONG LEFT TURN INTO AD ALONG RIGHT TURN O ALONG SCOTTBURGH OTTBURGH TAXI RANK O UMZINTO TAXI RANK. N INTO N2 FREEWAY T TURN INTO UMZUMBE
12.3	Т	URN INT		TION 79 RIGHT			IRN INTO UMZINTO O 2 FREEWAY ALONG L	LD MAIN ROAD, RIGHT EFT TURN INTO

		<b>transport</b> Department: Transport Province of KwaZulu-Nat	al	GAZETTE LGKZNG63-2017- MAR REGION: ALL
12.4	ALONG IS D946, ALO TAXI RAN AUTHORI -OR-	ONG RETURN FROM KWAI IKD949 LEFT TURN INTO E ITY TO HIBBERDENE.	LEFT TURN INTO PEAKSTONE D895, ALO HLONGWA STORE PICK AND DROP BACK TSHENI D950 PICK AND DROP ALONG KW	TO MORRISONS CLINIC /AHLONGWA TRIBAL
	ROAD RIG TURN TO	GHT TURN INTO BAISLY S	THORITY ROAD RIGHT TURN INTO PORT S TREET ALONG LEFT TURN INTO CONNOR G LEFT TURN TO PORT SHEPSTONE TAXI	STREET ALONG RIGHT
			E. ALL LOCAL ROUTES DROP AND PICK U	PS.
12.5	(ALBERT	LUTHULI FREEWAY), LEFT	RTON, ALONG ISIPOFU ROAD UP TO THE I I INTO MOORE ROAD OFF-RAMP, RIGHT I EED TO AN APPROVED TAXI RANK AT THE D RETURN AS PER 1.1.	NTO WARWICK AVENUE,
	INTO WA ROAD, IN	RWICK AVENUE, RIGHT IN	T THE CORNER OF WARWICK AVENUE AN TO ALICE STREET, RIGHT INTO MARKET I FREEWAY) ALONG THE M4, INTO THE M2 ME TAXI RANK.	ROAD, LEFT INTO MOORE
12.6	HIBBERD SHEPST(	ENE) LEFT INTO HIBBERD	ONG ISIPOFU ROAD TO OLD MAIN ROAD (F ENE SPAR TAXI RANK (DROP AND PICK U RN RIGHT INTO BAISLY STREET, RIGHT INT O NELSON MANDELA AVENUE, RIGHT INT	P)LEFT INTO PORT TO CONNOR STREET, LEFT
	ALONG N	IAIN ROAD, RIGHT INTO AI TO PORT SHEPSTONE TA	NGLICAN CHURCH ROAD, LEFT INTO NEL XI RANK.	SON MANDELA AVENUE,
	ALONG N	IARBURGH ROAD INTO INI DNE TAXI RANK ALONG TH	DUSTRIAL AREA, DROP AND PICK AND RE IE SAME ROUTE.	TURN INTO PORT
	ALONG N	RBAN OLD MAIN ROAD TO	E RIGHT INTO REYNOLD STREET, LEFT IN HIBBERDENE AND INTO ISIPOFU OLD MA T TURTON INTO MTWALUME TAXI RANK.	
	LEFT INT	O ISIPOFU ROAD TO MABI ALUME TAXI RANK.	HELENI SHAYA MOYA TAXI RANK, DROP A	ND PICK UP, AND RETURN
	FROM MT	ONE OLD MAIN ROAD, RIG TO REYNOLD STREET INT	NG KWAHLONGWA TRIBAL AUTHORITY R GHT INTO BAISLY STREET, LEFT INTO CON O PORT SHEPSTONE TAXI RANK AND RE	INOR STREET ALONG



FROM UMZINTO TAXI RANK ALONG MAIN ROAD RIGHT TURN INTO HIBBERDENE OLD MAIN RIGHT INTO MTWALUME TAXI RANK.

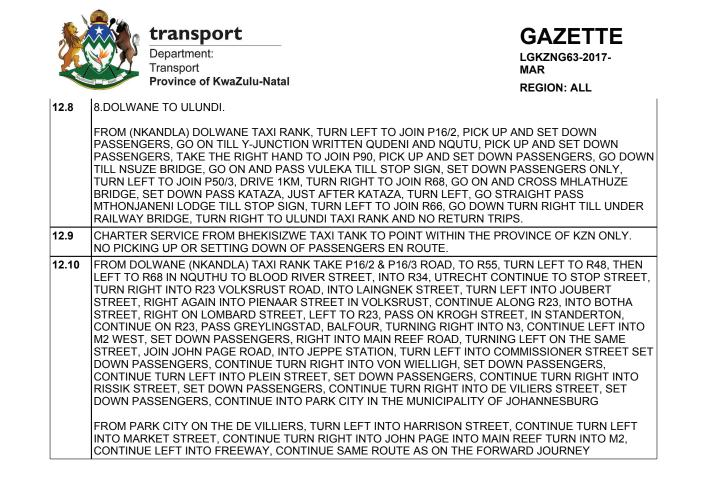
	transport         Department:         Transport         Province of KwaZulu-Natal		GAZETTE LGKZNG63-2017- MAR REGION: ALL
1)	Application Number: APP0086005	2)	Gazette Number: LGKZNG63-2017-MAR
3)	Applicant: BS NTOMBELA ID NO. 6502145369087 Association: NOT AVAILABLE	4)	Applicant Address: P.O BOX 1013 NQUTHU 3135
5)	Existing Licence Holder: NOT APPLICABLE ID NO. NOT APPLICABLE	6)	Existing Licence Holder Address: NOT APPLICABLE
7)	Type of application: NEW OPERATING LICENCE	8)	Operating Licence Number: NOTAVAILABLE
9)	Vehicle Type: OTHER	10)	1 X 0 (SEATED)
11)	Region: UMZINYATHI		
12.1	DEPART FROM 1093 MNCUBE STREET PICK TWO ONE CHILD, TURN LEFT MANGOSUTHU DRIVE AI TURN RIGHT TO DLADLA STREET TO PICK ONE O SCHOOL TO PICK ONE CHILD, TURN RIGHT TO M LEFT TO SIHAYO STREET THEN RIGHT TO MDLA AND TURN LEFT TO P54 TO EZINKONDLWANENI TOTAL GARAGE TO PICK TWO CHILDREN AND O MAKHOBA HALL TO PICK ONE CHILD AND PROCI R33 TO DUNDEE. TURN RIGHT TO OLD ACRE STI WILSON STREET TURN LEFT INTO EXCELSIOR S PROCEED AND TURN RIGHT TO TATHAM STREE RIGHT TO VICTORIA, THEN PROCEED, TURN RIG ICHTUS PRIMARY AND OFFLOAD THEN DRIVE B/ LEFT TO KARELLANDMAN AND PROCEED TO GLE STREET, TURN LEFT ON KEMP STREET TO SARE ON KEMP STREET TO DIRK UYS STREET TO GLE TURN LEFT TO KERK STREET TO BIGGERSBERG DE BEER STREET AND LEFT TO SOUTHEY ROAD PROCEED TO WASBANK ROAD TO GLENCOE VIO in the afternoon I follow the same route in reverse wh	ND RIGH CHILD, DI MALAMBA LOSE ST TO PICK CONTINUI EED ON F REET, TU STREET T T TO DUI SHT TO F( ACK ON T ENCOE, F ENCOE PI S PRIMAR O TO ML S DLET PRI	T TO MKABAYI ROAD TO PICK ONE CHILD, RIVE TO MANGOSUTHU DRIVE NEXT TO MGAZI DRIVE TO PICK THREE CHILDREN, TURN REET TO PICK THREE CHILDREN, PROCEED ONE CHILD AND DRIVE BACK TO R68 TO E ON R68 TO VULAMEHLO ,NEXT TO MV R68.ON THE INTERSECTION TURN LEFT ON JRN LEFT TO UNION STREET, TURN RIGHT TO O DUNDEE JUNIOR PRIMARY, OFFLOAD THEN NDEE HIGH OFFLOAD, PROCEED AND TURN OUCHE, THEN TURN LEFT TO HOSKINS TO THE SAME ROUTE TO TATHAM STREET, TURN TURN LEFT TO PETER VAN DER BERG IS HIGH OFFLOAD. FROM SAREL CONTINUE RIMARY, THEN OFFLOAD, CONTINUE AND RY OFFLOAD, PROCEED AND TURN RIGHT TO SULTAN SECONDARY OFFLOAD, THEN MARY AND OFFLOAD. THIS IS MY FINAL STOP.

		<b>transport</b> Department: Transport		GAZETTE LGKZNG63-2017- MAR		
~		Province of KwaZulu-Natal		REGION: ALL		
1)	Application	Number: APP0086006	2)	Gazette Number: LGKZNG63-2017-MAR		
3)	Applicant: X ID NO. 79031 Association:		4)	Applicant Address: PO BOX 426 EMONDLO KWAZULU-NATAL 3105		
5)	Existing Lice ID NO. NOT	ence Holder: NOT APPLICABLE APPLICABLE	6)	Existing Licence Holder Address: NOT APPLICABLE		
7)	Type of appl	ication: NEW OPERATING LICENCE	8)	Operating Licence Number: NOTAVAILABLE		
9)	Vehicle Type	: MINIBUS	10)	1 X 15 (SEATED) + 0 (STANDING)		
11)	Region: ZULULAND					
	FROM MVUHYANE TAXI RANK JOIN P199, PROCEED TO THE INTERSECTION TO MEET P258 WHICH IS MONDLO, NQUTU ROAD, TURN RIGHT UNTIL YOU REACH EMONDLO, AT THE FOUR WAY STOP, TURN RIGHT AT GOBINSIMBI ROAD, TURN LEFT R14 TO VRYHEID INTO VRYHEID ROAD, INTO R34, TURN INTO CHURCH STREET, AND PROCEED INTO THE VRYHEID PLAZA TAXI RANK, PICK UP AND RETURN,					
12.2	OF NQUT OSIZWEN	U TO BLOOD RIVER, PROCEED ALONG R	34, AN	TO P258 TO MEET P54, AT THE INTERSECTION D PASS UTRECHT, TURN LEFT INTO R37, INTO RTLY AND TURN RIGHT INTO R84 INTO ALLEN TURN ALONG THE SAME ROUTE.		
12.3	MONDLO INTO R33	, AND PROCEED AND PASS NKANDE PAS	S GRA	SECTION TURN LEFT INTO P258, TURN RIGHT CE INTO P54, TURN RIGHT TO BLOODRIVER, D TO, TURN TO THE RANK, OFF LOAD AND		
12.4	FROM M\	/UNYANE TO NQUTU				
	TURN LE			SECTION, TURN RIGHT INTO P258 INTO R9, OAD AND PICK UP PASSENGERS AND RETURN.		
12.5	FROM M	/UNYANE TO JOHANESSBURG				
	BLOODRI REACH N CONTINU TAXI RAN TAXI RAN	11, TURN RIGHT TO VOLKSRUST, USING E STANDERTON, TURN RIGHT USING P4/ IK, OFF LOAD PASSENGERS AND PROCE IK, OFF LOAD AND PICK UP AND RETURN	ODRIVI R23, C /4 TO N ED AL(	ER TAKE R34, PASS UTRECHT, UNTIL YOU ONTINUE ON P4/6, THAT BECOMES P4/5, I3 TO HEIDELBERG, TURN TO VOSLOORUS ONG N3 AND PROCEED TO JOHANNESBURG		
12.6	FROM M\	/UNYANE TO DURBAN				
	MONDLO INTO R34 INTO STA PASS DU	, TURN RIGHT INTO R14 AND PASS VRYH , PASS MELMOTH INTO R32 AND PASS ES NGER AND PASS INTO R15 INTO FREEW.	EID IN SHOWE AY R28 OCEEL	SIGN, TURN RIGHT USING P258 AND PASS TO R34 AND PASS MELMOTH, TURN RIGHT E INTO R20, PASS GINGINDLOVU INTO R23 3, OFF RAMP BALLITO, INTO UMGENI ROAD, D TO BEREA MARKET AND INTO UNIVERSITY E.		

K		24	two man a wt		0 A 7 E T E
2			transport Department:		GAZETTE
2			Transport		LGKZNG63-2017- MAR
	AND STOLEN	STATE STATE	Province of KwaZulu-Natal		REGION: ALL
1)	Ар	plication N	lumber: APP0086007	2)	Gazette Number: LGKZNG63-2017-MAR
3)	ĪD	<b>NO</b> . 56011	M DLADLA 65402082 BHEKISIZWE TAXI ASSOCIATION	4)	Applicant Address: PO BOX 182 NKANDLA 3855
5)			nce Holder: NOT APPLICABLE APPLICABLE	6)	Existing Licence Holder Address: NOT APPLICABLE
7)	Ту	pe of appli	cation: NEW OPERATING LICENCE	8)	Operating Licence Number: NOTAVAILABLE
9) 11)		hicle Type gion: UTH	: MINIBUS	10)	1 X 15 (SEATED) + 0 (STANDING)
, <u> </u>		<u> </u>			
12.1	12.1 FROM (NKANDLA) DOLWANE TAXI RANK, TURN RIGHT TO JOIN P16/3, SET DOWN, PICK UP PASSENGERS, JUST BEFORE JOHNSONS DRIFT BRIDGE, TURN LEFT TO JOIN P15, PICK UP AND SET DOWN PASSENGERS, GO AHEAD TILL NSUZE BRIDGE, PICK AND SET DOWN PASSENGERS, CROSS IT UP TO LINDELA, AT THE STOP SIGN, SET DOWN PASSENGERS ONLY, RIGHT ON P15, GO AHEAD TILL STOP SIGN P50/2, TURN RIGHT, GO STRAIGHT AND PASS GEORGE HOTEL AT ESHOWE, TAKE LEFT TO ESHOWE TAXI RANK AND RETURN.				
12.2		AHEAD TI TAKE THE PASSENG ON AND C STOP SIG	LL Y-JUNCTION, WRITTEN QUDENI AND E RIGHT HAND TO JOIN P90, GO DOWN A ERS, GO AND PASS VULEKA, GO AHEAE CROSS MHLATHUZE BRIDGE, SET DOWN N, TURN RIGHT TO JOIN R34, FROM ULU	NQUTU ND CRO AGAIN PASSE INDI, SE	PICK UP AND SET DOWN PASSENGERS, GO , PICK UP AND SET DOWN PASSENGERS, DSS NSUZE BRIDGE, PICK UP AND SET DOWN I TILL STOP SIGN, TURN LEFT TO JOIN R68, GO INGERS, GO PASS KTAZA, STRAIGHT ON TILL IT DOWN PASSENGERS, GO STRAIGHT TILL LEFT AGAIN INTO MELMOTH TAXI RANK.
12.3		JUNCTÌO DOWN PA TAXI RAN THE STOF THE 4 WA	N, WRITTEN QUDENI AND NQUTU, TAKE SSENGERS, DRIVE ON TO PASS EKOMB K, PASS MACHUWNINI CLINIC, UP TO SL P SIGN TURN LEFT TO JOIN R68, SET DO	THE LEI E POLIO UTSHAI WN PAS	JOIN P16/2, PICK UP SET DOWN GO ON THE Y- FT HAND TO JOIN P16/3, PICK UP AND SET CE STATION AND HOSPITAL, PASS QUDENI NA PICK UP AND SET DOWN PASSENGERS, ON SSENGERS AND GO STRAIGHT TO NQUTU, AT ERS, TURN LEFT TO NQUTU TAXI RANK AND
12.4		8.DOLWA	NE TO ULUNDI.		
		PASSENG PASSENG TILL NSUZ TURN LEF BRIDGE, S MTHONJA	ERS, TAKE THE RIGHT HAND TO JOIN P ZE BRIDGE, GO ON AND PASS VULEKA T T TO JOIN P50/3, DRIVE 1KM, TURN RIGI SET DOWN PASS KATAZA, JUST AFTER F	I QUDEN 90, PICH ILL STC HT TO J (ATAZA FT TO J	NI AND NQUTU, PICK UP AND SET DOWN K UP AND SET DOWN PASSENGERS, GO DOWN OP SIGN, SET DOWN PASSENGERS ONLY, OIN R68, GO ON AND CROSS MHLATHUZE , TURN LEFT, GO STRAIGHT PASS OIN R66, GO DOWN TURN RIGHT TILL UNDER
12.5		LEFT TO I TURN RIG STREET, I STREET, CONTINU M2 WEST STREET, I DOWN PA CONTINU RISSIK ST DOWN PA	R68 IN NOUTHU TO BLOOD RIVER STREE BHT INTO R23 VOLKSRUST ROAD, INTO L RIGHT AGAIN INTO PIENAAR STREET IN RIGHT ON LOMBARD STREET, LEFT TO F E ON R23, PASS GREYLINGSTAD, BALFC , SET DOWN PASSENGERS, RIGHT INTO JOIN JOHN PAGE ROAD, INTO JEPPE ST SSENGERS, CONTINUE TURN RIGHT INT E TURN LEFT INTO PLEIN STREET, SET I REET, SET DOWN PASSENGERS, CONTI SSENGERS, CONTINUE INTO PARK CITY RK CITY ON THE DE VILLIERS, TURN LEF	ET, INTC AINGNE VOLKSI R23, PA DUR, TU MAIN R ATION, TO VON DOWN F INUE TU Y IN THE T INTO	RUST, CONTINUE ALONG R23, INTO BOTHA SS ON KROGH STREET, IN STANDERTON, RNING RIGHT INTO N3, CONTINUE LEFT INTO EEF ROAD, TURNING LEFT ON THE SAME TURN LEFT INTO COMMISSIONER STREET SET WIELLIGH, SET DOWN PASSENGERS, PASSENGERS, CONTINUE TURN RIGHT INTO JRN RIGHT INTO DE VILIERS STREET, SET
			E LEFT INTO FREEWAY, CONTINUE SAM		



		transport Department: Transport Province of KwaZulu-Natal			GAZETTE LGKZNG63-2017- MAR REGION: ALL
1)	Application N	lumber: APP0086008	2)	Gazette Number: LG	KZNG63-2017-MAR
3)	Applicant: M ID NO. 51092 Association:		4)	<b>Applicant Address:</b> PO BOX 344 NKANDLA KWA ZULU NATAL	
5)	Existing Lice ID NO. NOT A	nce Holder: NOT APPLICABLE PPLICABLE	6)	3855 Existing Licence Ho NOT APPLICABLE	lder Address:
7)	Type of appli	cation: NEW OPERATING LICENCE	8)	Operating Licence N	umber: NOTAVAILABLE
9)	Vehicle Type	: MINIBUS	10)	1 X 15 (SEATED) + 0	(STANDING)
11)	Region: UTH	UNGULU			
12.1	1 1. DOLWANE TO PIETERMARITZBURG. FROM (NKANDLA) DOLWANE TAXI RANK, TURN RIGHT ON P16/2, PICK UP AND SET DOWN, TO JOHNSON'S DRIFT UP TO KRANSKOP, PICK UP ON THE STOP SIGN, TURN RIGHT SET DOWN TO JOIN R74, GO (RESTRICTED FROM PICKING UP AND SETTING DOWN) PASS KRANSKOP, BEFORE GREYTOWN, TURN LEFT TO JOIN R33, GO AHEAD TO PASS MISAPH, AT THE STOP SIGN TURN LEFT TO JOIN R33 AND GREYTOWN ROAD, BHAMBATHA ROAD, JUST BEFORE ENTERING THE TOWN (PIETERMARITZBURG), TURN RIGHT TO MASUKWANE TAXI RANK AND NOT RETURN TRIP.				
12.2	TO KRÀN PASS STA	(ANDLA) DOLWANE TAXI RANK, TURN RIG SKOP, ON THE STOP SIGN TURN RIGHT TO NGER AND KEEP LEFT TO JOIN N2 TO DU IOIN MARKET STREET, TURN LEFT TO MA	o join Jrban	I R74, PASS KRANSKO I, TURN LEFT TO JOIN	OP, DOWN TO STANGER, I VICTORY STREET, TURN
12.3	PASSENG BRIDGE, (	ANDLA) DOLWANE TAXI RANK, TURN RIG ERS TO JOHNSONS DRIFT, PICK UP AND GO UP AND PASS GCOTHOYI, PICK UP AN P SIGN TURN RIGHT TO KRANSKOP TAXI F	SET D D SET	OWN PASSENGERS, DOWN PASSENGERS	CROSS THE TUGELA
12.4	P16/2, GO PICK UP A CROSS IT	ANDLA) DOLWANE TAXI RANK, TURN LEF AHEAD TILL Y-JUNCTION, WRITTEN QUD ND SET DOWN PASSENGERS, GO ON TIL GO ON AND PASS VULEKA ON THE TARR STRAIGHT TO TOWN PASS POLICE STAT	ENI AN L NSU RED RO	ND NQUTU, TAKE THE ZE BRIDGE, NO PICK DAD TILL STOP SIGN,	RIGHT HAND, JOIN P90, UP AND SET DOWN, TURN RIGHT TO JOIN
12.5	PASSENG DOWN PA UP TO LIN STOP SIG	ANDLA) DOLWANE TAXI RANK, TURN RIG IERS, JUST BEFORE JOHNSONS DRIFT BF SSENGERS, GO AHEAD TILL NSUZE BRID IDELA, AT THE STOP SIGN, SET DOWN PA N P50/2, TURN RIGHT, GO STRAIGHT AND TAXI RANK AND RETURN.	RIDGE, GE, PI SSEN	, TURN LEFT TO JOIN CK AND SET DOWN F GERS ONLY, RIGHT C	P15, PICK UP AND SET PASSENGERS, CROSS IT ON P15, GO AHEAD TILL
12.6	AHEAD TI TAKE THE PASSENG ON AND C STOP SIG	LWANE TAXI RANK, TURN LEFT TO JOIN F LL Y-JUNCTION, WRITTEN QUDENI AND N RIGHT HAND TO JOIN P90, GO DOWN AN ERS, GO AND PASS VULEKA, GO AHEAD A ROSS MHLATHUZE BRIDGE, SET DOWN F N, TURN RIGHT TO JOIN R34, FROM ULUN RAGE, TURN LEFT ON VICTORIA STREET,	QUTU ID CRO AGAIN PASSE IDI, SE	, PICK UP AND SET DO DSS NSUZE BRIDGE, TILL STOP SIGN, TUI NGERS, GO PASS KT T DOWN PASSENGE	OWN PASSENGERS, PICK UP AND SET DOWN RN LEFT TO JOIN R68, GO AZA, STRAIGHT ON TILL RS, GO STRAIGHT TILL
12.7	JUNCTION DOWN PA TAXI RAN THE STOP THE 4 WA	ANDLA) DOLWANE TAXI RANK, TURN LEF N, WRITTEN QUDENI AND NQUTU, TAKE TI SSENGERS, DRIVE ON TO PASS EKOMBE K, PASS MACHUWNINI CLINIC, UP TO SLU SIGN TURN LEFT TO JOIN R68, SET DOW Y STOP, TURN RIGHT TO SET DOWN PAS ITHE SAME AS ABOVE.	HE LEI POLIO TSHAI /N PAS	FT HAND TO JOIN P16 CE STATION AND HOS NA PICK UP AND SET SSENGERS AND GO S	5/3, PICK UP AND SET SPITAL, PASS QUDENI DOWN PASSENGERS, ON STRAIGHT TO NQUTU, AT



		transport         Department:         Transport         Province of KwaZulu-Natal		GAZETTE LGKZNG63-2017- MAR REGION: ALL
1)	Application	Number: APP0086021	2)	Gazette Number: LGKZNG63-2017-MAR
3)	ID NO. 5208	: SIZWE TRANSPORT ASSOCIATION	4)	Applicant Address: 2 HIGHLAND ROAD LADYSMITH KWAZULU-NATAL
				3370
5)		ence Holder: NOT APPLICABLE APPLICABLE	6)	Existing Licence Holder Address: NOT APPLICABLE
7)	Type of app	lication: NEW OPERATING LICENCE	8)	Operating Licence Number: NOTAVAILABLE
9)	Vehicle Typ	e: MIDIBUS	10)	1 X 21 (SEATED) + 0 (STANDING)
11)	Region: UT	HUKELA		
12.1	FROM L STREET VOSLOC	,PORT STREET,R103 TO N3,VIA HARRISM DRUS TO JOHANNESBURG,VIA M2 WEST	IITH,WAF TO HARF	REET,QUEEN STREET,LYELL STREET,KING RDEN,VILLIERS,HEIDELBERG,DROP AT ROW ROAD,COMMISSIONER STREET,RISSIK D THE SAME ROUTE BACK TO LADYSMITH.

		<b>transport</b> Department: Transport Province of KwaZulu-Natal		<b>GAZETTE</b> LGKZNG63-2017- MAR REGION: ALL
1)	Application I	Number: APP0086022	2)	Gazette Number: LGKZNG63-2017-MAR
3)	Applicant: M ID NO. 52082 Association: (LADYSMITH	35384082 SIZWE TRANSPORT ASSOCIATION	4)	Applicant Address: 2 HIGHLAND ROAD LADYSMITH KWAZULU-NATAL
				3370
5)	Existing Lice ID NO. NOT A	ence Holder: NOT APPLICABLE APPLICABLE	6)	Existing Licence Holder Address: NOT APPLICABLE
7)	Type of appl	ication: NEW OPERATING LICENCE	8)	Operating Licence Number: NOTAVAILABLE
9)	Vehicle Type	: MIDIBUS	10)	1 X 22 (SEATED) + 0 (STANDING)
11)	Region: UTH	UKELA		
12.1				

		<b>transport</b> Department: Transport Province of KwaZulu-Natal		<b>GAZETTE</b> LGKZNG63-2017- MAR REGION: ALL
1)	Application N	lumber: APP0086024	2)	Gazette Number: LGKZNG63-2017-MAR
3)	Applicant: P\ ID NO. 59041 Association: (LADYSMITH	20885080 SIZWE TRANSPORT ASSOCIATION	4)	Applicant Address: NO.2 HIGHLAND RD LADYSMITH 3370
5)	Existing Lice ID NO. NOT A	nce Holder: NOT APPLICABLE APPLICABLE	6)	Existing Licence Holder Address: NOT APPLICABLE
7)	Type of appli	cation: NEW OPERATING LICENCE	8)	Operating Licence Number: NOTAVAILABLE
9)	Vehicle Type	: MINIBUS	10)	1 X 15 (SEATED) + 0 (STANDING)
11)	Region: UTH	UKELA		
12.1				

		<b>transport</b> Department: Transport Province of KwaZulu-Natal		GAZETTE LGKZNG63-2017- MAR REGION: ALL
1)	Application N	lumber: APP0086026	2)	Gazette Number: LGKZNG63-2017-MAR
3)	Applicant: P\ ID NO. 59041 Association: (LADYSMITH	20885080 SIZWE TRANSPORT ASSOCIATION	4)	Applicant Address: 2 HIGHLAND AGRA ROAD LADYSMITH 3370
5)	Existing Lice ID NO. NOT A	nce Holder: NOT APPLICABLE APPLICABLE	6)	Existing Licence Holder Address: NOT APPLICABLE
7)	Type of appli	cation: NEW OPERATING LICENCE	8)	Operating Licence Number: NOTAVAILABLE
9)	Vehicle Type	: MINIBUS	10)	1 X 15 (SEATED) + 0 (STANDING)
11)	Region: UTH	UKELA		
12.1	FROM LA STREET,F VOSLOOF	PORT STREET,R103 TO N3,VIA HARRISM RUS TO JOHANNESBURG,VIA M2 WEST	1ITH,WAI TO HARI	REET,QUEEN STREET,LYELL STREET,KING RDEN,VILLIERS,HEIDELBERG,DROP AT ROW ROAD,COMMISSIONER STREET,RISSIK O THE SAME ROUTE BACK TO LADYSMITH.

	transport           Department:           Transport           Province of KwaZulu	u-Natal			GAZETTE LGKZNG63-2017- MAR REGION: ALL	
1)	Application Number: APP0086027	,	2)	Gazette Number: LG	KZNG63-2017-MAR	
3)	Applicant: TE MAKHANYA ID NO. 7901017285083 Association: IZINGOLWENI TAXI ( ASSOCIATION		4)	Applicant Address: P.O BOX 134 IZINGOLWENI 4260		
5)	Existing Licence Holder: NOT APF ID NO. NOT APPLICABLE	PLICABLE	6)	Existing Licence Hol NOT APPLICABLE	der Address:	
7)	Type of application: NEW OPERA	TING LICENCE	8)	Operating Licence N	umber: NOTAVAILABLE	
9)	Vehicle Type: MINIBUS		10)	1 X 14 (SEATED) + 0	(STANDING)	
11)	Region: UGU-OGWINI					
12.1	FROM APPROVED TAXI RANK TAXI RANK BAMBULA TAXI RA AND RETURN ALONG THE FOI	NK, TURN LEFT TO P73	32 RC	OAD TO GCILIMA TAXI	284 INTO APPROVED RANK, OFFLOAD, LOAD	
12.2	FROM APPROVED TAXI RANK TO CHIBINI TAXI RANK. OFF L					
12.3	FROM APPROVED TAXI RANK PROCEED ALONG M4 TO DUR FORWARD ROUTE IN REVERS	BAN APPROVED TAXI I				
12.4	FROM IZINGOLWENI TAXI RAN AND RETURN ALONG THE FOI				RANK. OFFLOAD, LOAD	
12.5	FROM IZINGOLWENI TAXI RAN RANK.OFFLOAD, LOAD AND R					
12.6	FROM IZINGOLWENI TAXI RAN TAXI RANK AND RETURN ALO		RN LE	FT TO P732 AND STR	AIGHT TO MARGATE	
12.7	IZINGOLWENI TO THUNGWA	TAXI RANK.				
	FROM IZINGOLWENI TAXI RAN OFFLOAD, LOAD AND RETURN				O THUNGWA TAXI RANK.	
12.8	IZINGOLWENI TO THONJENI /	MAHLABATHINI.				
	FROM IZINGOLWENI TAXI RAN MAHLABATHINI AND RETURN			IRN RIGHT TO D860 T	O THONJENI /	
12.9	IZINGOLWENI TO PORT SHEP	STONE TAXI RANK.				
	FROM IZINGOLWENI TAXI RAN SHEPSTONE TAXI RANK AND				GHT THROUGH TO PORT	
12.1	0 FROM IZINGOLWENI TAXI RAN	FROM IZINGOLWENI TAXI RANK TURN TO N2-22 ORIBI FLATS AND RETURN ALONG THE SAME ROUTE.				
12.1	1 FROM IZINGOLWENI TAXI RAN OFFLOAD, LOAD AND RETURN				O BIZANA TAXI RANK.	

		<b>transport</b> Department: Transport Province of KwaZulu-Natal		GAZETTE LGKZNG63-2017- MAR REGION: ALL
1)	Application I	Number: APP0086028	2)	Gazette Number: LGKZNG63-2017-MAR
3)	ID NO. 79010	IZINGOLWENI TAXI OWNERS	4)	Applicant Address: P.O BOX 134 IZINGOLWENI 4260
5)	Existing Lice ID NO. NOT /	ence Holder: NOT APPLICABLE APPLICABLE	6)	Existing Licence Holder Address: NOT APPLICABLE
7)	Type of appl	ication: NEW OPERATING LICENCE	8)	Operating Licence Number: NOTAVAILABLE
9)	Vehicle Type	: MINIBUS	10)	1 X 14 (SEATED) + 0 (STANDING)
11)	Region: UGL	J-OGWINI		
12.1	TAXI RAN		P732 R0	4. PROCEED ALONG P284 INTO APPROVED DAD TO GCILIMA TAXI RANK, OFFLOAD, LOAD E.
12.2	PROM APPROVED TAXI RANK IN IZINGOLWENI TURN RIGHT INTO P284,INTO N2,TURN LEFT INTO P58, TO CHIBINI TAXI RANK. OFF LOAD, LOAD AND RETURN ALONG THE FORWARD ROUTE IN REVERSE.			
12.3	PROCEEI			FT INTO N2-22, AND TURN LEFT INTO M4. K. OFFLOAD, LOAD AND RETURN ALONG THE
12.4		NGOLWENI TAXI RANK TAKE P284 TO EL URN ALONG THE FORWARD ROUTE IN F		DRE APPROVED TAXI RANK. OFFLOAD, LOAD E.
12.5		NGOLWENI TAXI RANK TURN LEFT TO N FLOAD, LOAD AND RETURN ALONG THE		OCEED ALONG N2-22 INTO HARDING TAXI ARD ROUTE IN REVERSE.
12.6		NGOLWENI TAXI RANK TAKE P284 AND T IK AND RETURN ALONG THE SAME ROU		EFT TO P732 AND STRAIGHT TO MARGATE
12.7		NGOLWENI TAXI RANK TAKE P284, TURN ), LOAD AND RETURN ALONG THE FORW		TO P57 ROAD AND INTO BIZANA TAXI RANK. OUTE IN REVERSE.
12.8	FROM IZI	NGOLWENI TAXI RANK TURN TO N2-22 C	RIBI FL	ATS AND RETURN ALONG THE SAME ROUTE.
12.9	IZINGOLV	VENI TO PORT SHEPSTONE TAXI RANK.		
		NGOLWENI TAXI RANK TAKE P284, THEN DNE TAXI RANK AND RETURN ALONG TH		LEFT TO N2-22 STRAIGHT THROUGH TO PORT ROUTE.
12.1	0 IZINGOL	WENI TO THONJENI / MAHLABATHINI.		
		NGOLWENI TAXI RANK, TURN LEFT TO N ATHINI AND RETURN ALONG THE SAME F		
12.1	1 IZINGOL	WENI TO THUNGWA TAXI RANK.		
		NGOLWENI TAXI RANK TURN LEFT TO N ), LOAD AND RETURN ALONG THE FORV		IRN RIGHT TO D1084 TO THUNGWA TAXI RANK. OUTE IN REVERSE.

1) 3) 5)	Applicant: N ID NO. 5912 Association DISTANCE	145803087 : MTUBATUBA TAXI OWNERS L&L	2) 4) 6)	GAZETTE LGKZNG63-2017- MAR REGION: ALL Gazette Number: LGKZNG63-2017-MAR Applicant Address: PO BOX 998 MTUBATUBA KWAZULU-NATAL 3935 Existing Licence Holder Address:
7)	ID NO. NOT	APPLICABLE	8)	NOT APPLICABLE Operating Licence Number: NOTAVAILABLE
.,	. Jpc of upp		0,	
9)	Vehicle Typ		10)	1 X 14 (SEATED) + 0 (STANDING)
11)		KHANYAKUDE		
12.1	MTUBAT	UBATO DURBAN.		
	ROAD, T TO ROAI CAN ONI DURBAN ROAD, T ROAD, S TWO PO RESTRIC ALTERN FROM AI RIVERVI MTHUNZ STRAIGH ROAD, T UMNGEN RETURN ALTERN FROM AI RIVERVI TOLLGA PROCEE STRAIGH	URN RIGHT ON P237 ROAD, JOIN N2 ROAD, D R102, PASS EMPANGENI, STANGER, TON LY BE DONE) THAN JOIN M41 ROAD, PASS ( I, TURN RIGHT ON ARGYLE STREET, TURN URN RIGHT TO ALICE STREET STRAIGHT T TRAIGHT TO DURBAN STATION AND RETUR INTS. CTIONS: NO PICKING UP ALONG THE ROUTI ATIVE ROUTE. PPROVED TAXI RANK IN MTUBATUBA, TURI EW ROAD, TURN RIGHT ON P237 ROAD, JO INI TOLLGATE, MVOTI PLAZA, TURN LEFT ( AT TO DURBAN, JOIN ARGYLE STREET, TUR URN RIGHT PROCEED TO WARWICK AVENI IN ROAD, TURN LEFT, PROCEED ON UMNGE IN ATIVE ROUTE. PROVED TAXI RANK IN MTUBATUBA, TURI COMPANY AND	TURI GAAT GATEN LEFT O UMI RN NC E. N LEF IN N2, DN M4 RN LEF IN RC N LEF TURN PROC	, PROCEED STRAIGHT ON FREEWAY, PASS ROAD, PASS BALLITO, MHLANGA, LALUCIA, FT UMNGENI ROAD, PROCEED LEOPARD JRN RIGHT ALICE STREET, STRAIGHT TO DAD, STRAIGHT TO DURBAN STATION AND T ON INYATHI ROAD, TURN LEFT ON I LEFT, PROCEED STRAIGHT PASS MTHUNZINI EED STRAIGHT, TURN LEFT ON ROAD R102,
12.2	2 FROM APPROVED TAXI RANK IN MTUBATUBA, TURN LEFT ON INYATHI ROAD, TURN LEFT ON RIVERVIEW ROAD, TURN RIGHT ON P237 ROAD, JOIN N2, BEFORE EMPANGENI, TURN RIGHT, JOIN ROAD R102, PASS EMPANGENI, PASS GINGINDLOVU, TURN RIGHT ON ROAD P459, STRAIGHT TO MANDENI TAXI RANK AND RETURN. RESTRICTION: ONLY DROPPING OF PASSENGERS IS ALLOWED.			
12.3	MTUBAT	UBA TO EMPANGENI.		
	RIVERVI RIGHT T	O JOIN ROAD R102, PROCEED STRAIGHT T	IN N2, O EMI	EFT ON INYATHI ROAD, TURN LEFT ON , TURN LEFT AND PROCEED STRAIGHT, TURN PANGENI, TAKE TURNER ROAD, STRAIGHT TO )N R34, TURN RIGHT TO A-RANK AND RETURN.

		transport		0 A 35TT5
		transport Department:	-	GAZETTE
		Transport		LGKZNG63-2017- MAR
AND REAL	ALL SUBS	Province of KwaZulu-Nat	tal	REGION: ALL
12.4	MTUBAT	JBA TO RICHARDSBAY.		
	TURN RIG	HT ON P237 ROAD, JOIN I	TUBATUBA, TURN LEFT INYATHI ROAD, I N2, TURN LEFT, PROCEED STRAIGHT, TU ND PROCEED ON ROAD P517,CROSS N2,	JRN RIGHT ON D249,
12.5	MTUBATU	IBA TO HLABISA.		
	TAXI RAN	K GO STRAIGHT, JOIN JO	TUBATUBA TO APPROVED TAXI RANK IN HN ROSS HIGHWAY, TURN LEFT JOIN R T TO HLABISA AND RETURN.	
12.6	MTUBAT	JBA TO NONGOMA.		
	MTUBATU ROAD P23	JBA TAXI RANK, JOIN INY/ 35/1, PASS HLABISA, NO F	TUBATUBA TO APPROVED TAXI RANK IN ATHI ROAD, TURN RIGHT ON RIVERVIEW PICKING UP ANDDROPPING OFF OF PAS EED STRAIGHT TO NONGOMA TAXI RAN	/ ROAD, STRAIGHT TO JOIN SENGERS, PROCEED
12.7	7. MTUBA	TUBA TO HLUHLUWE.		
	MTUBATU RIVERVIE	IBA TAXI RANK, STRAIGH W ROAD, TURN RIGHT AN	TUBATUBA TO APPROVED TAXI RANK IN T TO JOHN ROSS HIGHWAY, JOIN ROAD ND PROCEED STRAIGHT JOINING N2 RO ILUWE TAXI RANK AND RETURN.	P327, TURN LEFT JOINING
12.8	8. FROM I	KWAMAZIBUKO TAXI RAN	K TO MTUBATUBA TAXI RANK.	
	ECHIBINI,	PROCEED STRAIGHT ON	WAMAZIBUKO TO APPROVED TAXI RANK I P235/1, AND PASS MPUKUNYONI, MADI T TO MTUBATUBA TAXI RANK.	
12.9	FROM SO	MKHELE TAXI RANK TO N	/TUBATUBA TAXI RANK.	
	STRAIGH MANYAM	T TO ROAD P235/1, PASS	OMKHELE TO APPROVED TAXI RANK IN MGWAZENI SCHOOL, MGEZA, NKWALIN , ZAKHE BOTTLE STORE, MASUKU DIREC	I, MDOLOMBÁ, NINELA
12.10	FROM PH	IAPHASI TAXI RANK TO M	ITUBATUBA TAXI RANK.	
	STORE, D ESIGQOK STATION,	UTCH REFORM CHURCH WENI, NKOMBOSE, MNYA CROSS N2 ROAD, JOIN F	HAPHASI TO APPROVED TAXI RANK IN M , KWASHANDU STORE, JOIN ROAD P484 AKAZI, MDUNGE BUTCHERY, EMNGAMAZ 2237, TURN LEFT ON RIVERVIEW ROAD, TAXI RANK AND RETURN.	, VIA SWELIHLE STORE, ZINI, FOUR OF US SERVICE
	ALTERNA	TIVE ROUTE		
	ROAD VIA RIVERVIE	MYAKAZA, NKOMBOSE, W ROAD AND TURN RIGH	HAPHASI TO APPROVED TAXI RANK IN M BHOBOZA, CROSS N2 AND JOIN ROAD P IT TO JOIN INYATHI ROAD, AND TURN RI RAIGHT TO MTUBATUBA TAXI RANK AND	237 TURN LEFT ON IGHT AGAIN TO JOIN
12.11	FROM TA	XI RANK IN RIVERVIEW TO	O MTUBATUBA TAXI RANK.	
			IVERVIEW TO APPROVED TAXI RANK IN JBA PRIMARY SCHOOL, DIRECT TO MTU	
12.12	FROM TA	XI RANK IN VULAMEHLO	TO MTUBATUBA TAXI RANK.	
			ULAMEHLO, PASS EMALANDA H.P.SCHO IN ROAD P235, STRAIGHT TO MTUBATUE	

		transport Department: Transport Province of KwaZulu-Na		GAZETTE LGKZNG63-2017- MAR REGION: ALL
12.13	FROM TA	XI RANK IN KWAMSANE	TOWNSHIP TO MTUBATUBA TAXI RAI	
	FROM MT TURN RIG SUPERMA	UBATUBA TAXI RANK, TU GHT ON ROAD P237, TUR	ATUBATUBA TO APPROVED TAXI RAN URN LEFT ON INYATHI ROAD, TURN L N LEFT ON N2 ROAD PASS FOUR OF URN TO THE TAXI RANK AND RETURI	EFT ON RIVERVIEW ROAD, THEN US, MKHONZA, EGUGULETHU
12.14	MTUBATU JOIN N2 F	JBA, PASS NKUNDUSI, Q	IKUNDUSI, JOIN ROAD D1992 TO APP AKWINI, MFEKAYI, EMPANGENI, JOIN N ROAD P237, NQIMULANE, TURN RIC RANK AND RETURN.	ROAD P380, TURN RIGHT TO
12.15	ST LUCIA			
	-	37 STRAIGHT TO MTUBA	ST LUCIA TO APPROVED TAXI RANK II TAXI RANK AND RETURN (NO INTERI	
12.16	FROM MA	CHIBINI TO MTUBATUBA	A TAXI RANK	
	PASS NKO STRAIGH ESIGQOG	ONYANE H.P.SCHOOL, E T AND JOIN P235/1 ROAE	SIYEMBENI TO APPROVED TAXI RANK MANDLENI STORE, GUGULETHU STO ) AND TURN RIGHT VIA BHEDANGAYE SHT TO MTUBATUBA, TURN RIGHT ON RETURN	RE, MLAMULI L.P. SCHOOL, GO E, QUBUKA, MGXANYINI,
12.17	FROM TA	XI RANK IN GUNJANENI	TO MTUBATUBA TAXI RANK	
	MTSHENG KWAMAK P348 VIA ESHESHE KWAZONI	GWANA, PASS KWADLAM OTI NGENZENI, KWAGUN EGEDENI ESIQIWINI, GUI VENI, KWAXULU, KWADI DI, EPHAYINDINI, KWAQL	GUNJANENI TO APPROVED TAXI RANI IINI, KWAMBUYISA, KWAMANQELE, K IBI, KWAMABHALANE, KWASHOZI, KV NJANENI H.P.SCHOOL, KWAHLUMIZIN INGA, KWASHANGASE, KWAMANQELI JBUKA, JOIN ROAD P235/1 PASS EMG URN RIGHT JOHN ROSS HIGHWAY DI	WANKANYEZI, EGOSPEL, VAMAFELENTWENI, JOIN ROAD NQ, EMBENGENI, KWANKOSI, E, KWAFUKULA, EPARADAYISI, GXANYINI, ESIGQOGQOGQOWENI,
12.18	FROM TA	XI RANK IN MANANDINI T	TO MTUBATUBA TAXI RANK	
	KWANDO EMATSHA	DA, MTHIYANE, VUMASE ALINI, KWAZULU, TURN L	/ANANDI TO APPROVED TAXI RANK II , MNTAMBO, KWILIZA, JOIN N2 ROAD EFT ON ROAD P235/1, TURN LEFT ON RAIGHT TO MTUBATUBA TAXI RANK /	, TURN RIGHT PASS I ROAD P237 AND TURN RIGHT
12.19	FROM TA	XI RANK IN KWAMSHAYA	A TO MTUBATUBA TAXI RANK	
	MKHIZE, S TRADING LEFT, STR	SAGM CHURCH, NDLOVU STORE, PASS BHOBOZA	HAYA SCHOOL, MBUYASE, MGENGE, J MAJAMISA, MTHIYANE, ESIPHEKEPH A CROSS ROADS, GO STRAIGHT JOIN I INYATHI ROAD, RIGHT ON JOHN RO URN.	HEKENI, GEZINHLINIZIYO IING RIVERVIEW ROAD, TURN
12.20	MCHAKN D495 TUR MGUNDA	WINI SCHOOL, KWAJUBIS N RIGHT PASS KWAMAF NDLOVU, HAMBANATHI S	AGASELA TO APPROVED TAXI RANK I SA STORE, ZENZELE, ETHAYINI, KWA ULEKA CROSS ROAD, MNGOMEZULL STORE, KWANGQIMLANE MARKET TH AXI RANK AND RETURN.	NDABANDABA AND JOIN RAOD J, MCHAKWINI MARKET,

	<b>transport</b> Department:         Transport         Province of KwaZulu-Natal	GAZETTE LGKZNG63-2017- MAR REGION: ALL
12.21	FROM TAXI RANK IN NTONDWENI TO MTUBATUBA TAXI RANK.	
	FROM APPROVED TAXI RANK NTONDWENI TO APPROVED TAXI RA STORE ON ROAD D495, DUMA SCHOOL, MEYIWA, BUTHELEZI, HLAZ HIGH SCHOOL, WOZA STORE, EMBONGOLWENI AND KOIN RAOD D STORE, NDIMANDE BRIDGE, SEBENZANATHI TEA ROOM, MANZAMI NDIMANDE BRIDGE, SEBENZANATHI TEA ROOM, MANZAMINANDI SC BHEKUMUSA CHURCH, QEDUMONA STORE, EZAGILENI, EMGANWI RIVER STRAIGH TO JOIN N2 ROAD AND TURN RIGHT AT KWASQUM NKODIBE INTERSECTION TO JOIN ROAD P235/1DIRECT TO MTUBAT	ZANE, SIKOTHINI STORE, NDIMANDE 1913 TURN RIGHT PASS KHULEKANI NANDI SCHOOL, KHULEKANI STORE, CHOOL, MBONGWENI SCHOOL, INI EMKHUHLWINI, CROSS IHLAZANE IBE INTERSECTION THEN LEFT AT
12.22	FROM MTUBATUBA TAXI RANK TO POINTS WITHIN THE PROVINCE PICKING UP OR SETTING DOWN OF PASSENGERS EN ROUTE. BHEKUZULU TAXI RANK - MTUBATUBA TAXI RANK, 22074422074400 FROM TAXI RANK IN BHEKUZULU TO MTUBATUBA TAXI RANK FROM BHEKUZULU TO APPROVED TAXI RANK IN MTUBATUBA, PASS ENK TURN LEFT ON ROAD P235 1 VIA KWANINELA MANYAMFU, THANDA MTUBATUBA TAXI RANK AND RETURN NKUNDUSI TAXI RANK - MTUBATUBA TAXI RANK 22074422074400053411, KZNBRC00004511	053410, KZNBRC00004510 M APPROVED TAXI RANK IN OSI, THABETHE STORE, ESIBHAYI,
	FROM TAXI RANK IN NKUNDUSI TO MTUBATUBA TAXI RANK FROM A NKUNDUSI, JOIN ROAD D1992 TO APPROVED TAXI RANK IN MTUBA MFEKAYI, EMPANGENI, JOIN ROAD P380, TURN RIGHT TO JOIN N2 F P237, NQIMULANE, TURN RIGHT ON JOHN ROSS HIGHWAY, STRAIG RETURN.CK.	TUBA, PASS NKUNDUSI, QAKWINI, ROAD AND TURN LEFT ON ROAD
12.23	FROM TAXI RANK IN BHEKUZULU TO MTUBATUBA TAXI RANK.	
	FROM APPROVED TAXI RANK IN BHEKUZULU TO APPROVED TAXI F THABETHE STORE, ESIBHAYI, TURN LEFT ON ROAD P235 - VIA KWA STORE STAIGHT TO MTUBATUBA.	
12.24	HLUHLUWE DAM.	
	FROM APPROVED TAXI RANK IN HLUHLUWE DAM TO APPROVED TAMUTSHINI ON ROAD D856 VIA MVUTSHINI DEEP TANK, ETHEMPEL NIJIKIJELA, MPUKANE, GWABALANDA, DUTCH CHURCH, HLAZANE, MADANISHINI THEN JOIN ROAD P495 VIA OPHONDWENI, MGINIDI TI MSIZI LP SCHOOL THEN JOIN ROAD P235-1, GO STRAIGHT TO MTU	INI, KWAMTHOLO SCHOOL, THULASIBONE HIGH SCHOOL, EA ROOM, LINDOKUHLE STORE
12.25	FROM APPROVED TAXI RANK MONZI ON ROAD P397 TO APPROVED EGALOFINI, ESILENGENI, EMBANGWENI, E ONE AND JOIN ROAD P2 SAFCOL, 121 BATTALION, NORDAZE DIRECT AND RETURN.	
12.26	26. FROM APPROVED TAXI RANK IN MTUBATUBA TO APPROVED TA	AXI RANK IN KWA NGWANASE.
	FROM MTUBATUBA TAXI RANK STRAIGHT TO JOHN ROSS HIGHWA STRAIGHT TO N2 ROAD PROCEED STRAIGHT IN N2 ROAD THEN TU JOZINI PROCEED STRAIGHT ON N2 ROAD THEN TURN RIGHT ON RE SIKHEMELELE, PHELANDABA DIRECT TO MANGUZI TAXI RANK AND	JRN RIGHT ON ROAD P522-1 VIA OAD P522-1 VIA BHAMBANANA,
12.27	27. FROM APPROVED TAXI RANK IN MTUBATUBA TO APPROVED TA	XI RANK IN MBAZWANA.
	FROM MTUBATUBA TAXI RANK STRAIGHT TO JOHN ROSS HIGHWA' STRAIGHT TO N2 ROAD AND TURN RIGHT PROCEED STRAIGHT AN PROCEED TO JOIN ROAD P2-8 AND TURN LEFT THEN TURN RIGHT STRAIGHT VIA LOWER MKHUZE AND PROCEED STRAIGHT TO P466 MBAZWANE TAXI RANK AND RETURN.	D JOIN P453 VIA HLUHLUWE TO JOIN ROAD P466-1 PROCEED
12.28	NTAMU.	
	FROM APPROVED TAXI RANK IN NTAMU STORE TO APPROVED TAX VIA NKONYANA SCHOOL, MASANGO, KWANTULI, ETHANDENI, EKW ON ROAD P235-1 THEN JOIN JOHN ROSS HIGHWAY DIRECT TO MTU	AKHENI SCHOOL AND TURN LEFT

		<b>transport</b> Department: Transport Province of KwaZulu-Na	tal	GAZETTE LGKZNG63-2017- MAR REGION: ALL
12.29	29. MTUE	ATUBA TAXI RANK TO MI	KHUZE TAXI RANK.	
	ROSS HIG	GHWAY JOIN P237 ROAD		AXI RANK IN MKHUZE TURN INTO JOHN TO N2 ROAD THEN TURN RIGHT ON THE RETURN
12.30	ROAD VIA	A MYAKAZA, NKOMBOSE, EW ROAD AND TURN RIG	BHOBOZA, CROSS N2 ROAD	I RANK IN MTUBATUBA. FROM P484 AND JOIN ROAD P237 TURN LEFT ON ID TURN RIGHT AGAIN TO JOIN RETURN.
12.31	31. FROM	1 TAXI RANK IN BHEKAMA	NDLA TO TAXI RANK IN MTUB	BATUBA.
	MDUNGA MANGEN	NDLOVU, ZAMOKUHLE B EHLATHINI, KWAMKHON	AR, KWANQIMULANE, TURN R	D TAXI RANK IN MTUBATUBA, PASS RIGHT ON N2, VIA EMASUNDWINI, EFT TO JOIN ROAD P235/1, HEADING TO
12.32	32. FROM	I TAXI RANK IN SHIKISHE	LA TO MTUBATUBA TAXI RANI	К.
	STORE, 1		, PASS KWAMADABULI, SPHO	XI RANK IN MTUBATUBA, PASS SQUMBE DNGO, TURN LEFT TO JOIN ROAD P235/1,
12.33	33. FROM	APPROVED TAXI RANK	N MAZALA TO APPROVED TAX	XI RANK IN MTUBATUBA.
	MARKET,	JOIN N2 ROAD, TURN RI	GHT, PASS EMASUNDWINI, M	RANK IN MTUBATUBA, PASS MQELANE ONDI STRAIGHT, TURN LEFT AT BATUBA TAXI RANK AND RETURN.
12.34	34. FROM	APPROVED TAXI RANK	N OGENGELE TO APPROVED	TAXI RANK IN MTUBATUBA.
	ENKASE	NI, MDLETSHE, MGEZA, T	HANDANANI STORE, PHUMLAI	XI RANK IN MTUBATUBA, PASS NI, SOLOMDONI, MTHETHWA, SIBHAYI TUBATUBA TAX RANK AND RETURN.

		transport         Department:         Transport         Province of KwaZulu-Natal			GAZETTE LGKZNG63-2017- MAR REGION: ALL
1)	Application	Number: APP0086041	2)	Gazette Number: LG	KZNG63-2017-MAR
3)	ID NO. 6011	ZM MBONANI 255877087 a: KLIPRIVER TAXI ASSOCIATION	4)	Applicant Address: P.O BOX1429 LADYSMITH KWAZULU- NATAL 3370	
5)		ence Holder: NOT APPLICABLE APPLICABLE	6)	Existing Licence Hol NOT APPLICABLE	der Address:
7)	Type of app	lication: NEW OPERATING LICENCE	8)	Operating Licence N	umber: NOTAVAILABLE
9)	Vehicle Typ	e: MINIBUS	10)	1 X 15 (SEATED) + 0	(STANDING)
11)	Region: UT	HUKELA			
12.1	INBOUN FROM S DANSKF ALONG ROAD LO STREET	DS TO LADYSMITH/LYELL STREET TAXI F D: T CHADS BUS TERMINUS,ALONG ST.CH, AAL LOAD AND OFFLOAD ALONG HELP NEWCASTLE ROAD TURN LEFT INTO TH DAD AND OFFLOAD,ALONG ILLING ROAD TURN LEFT INTO CRAWSHAW ROAD IN ELL STREET TAXI RANK.	ADS ROA MEKAAR OMPSON D TURN R	ROAD TURN LEFT INT ROAD,ALONG THOM IGHT INTO ALFRED S	O NEWCASTLE ROAD PSON ROAD INTO ILLING TREET ALONG ALFRED
	RIGHT II ROAD,A	JND: YELL STREET TAXI RANK,TURN LEFT IN NTO LYELL STREET,ALONG LYELL STRE LONG NEWCASTLE ROAD TURN RIGHT I GHT INTO ST.CHADS ROAD OFFLOAD A	ET INTO NTO HEL	CRAWSHAW ROAD IN PMEKAAR ROAD ALO	TO NEWCASTLE NG HELPMEKAAR ROAD

		transport Department: Transport Province of KwaZulu-Natal			GAZETTE LGKZNG63-2017- MAR REGION: ALL
1)	Application I	Number: APP0086099	2)	Gazette Number: LG	KZNG63-2017-MAR
3)	ID NO. 55092	W. NTOMBELA 45301085 SIZWE TAXI ASSOCIATION	4)	Applicant Address: PO BOX 15571 ARBOR PARK NEWCASTLE 2940	
5)	Existing Lice ID NO. NOT /	ence Holder: NOT APPLICABLE APPLICABLE	6)	Existing Licence Hol NOT APPLICABLE	der Address:
7)	Type of appl	ication: NEW OPERATING LICENCE	8)	Operating Licence N	umber: NOTAVAILABLE
9)	Vehicle Type		10)	1 X 14 (SEATED) + 0	(STANDING)
11)	Region: AMA	JUBA			
12.1		SIZWENI TO MADADENI FROM OSIZWENI T OAD TRANSPORT TO JOIN P483 AT EMPO BR1.			
12.2	PASSING	II TO MADADENI ALL SECTION AT OSIZWE EMPOMPINI TEKU,KHUZANI THEN TURN F / THEN USE ANY OTHER AUTHORISED PU AMAJUBA REGIONAL OFFICE USE ALL RAI	right Blic 1	TO JOIN BR2 INTO MA RANSPORT ROUTE V	ADADENI PASSING (IA MADADENI SHOPPING
12.3	TOWARD LEFT INTO RANK.RE OSIZWEN RIGHT IN INTO NEV TO AND F ESIMBOM STREET,I SUTHERL AS FORW MANZAN/ INTO HAF INTO NEV TO AND F ALBERT V LEFT INTO RANK.RE	II TO NEWCASTLE AND RETURNA. FROM ( S EMPOMPINI AND JOIN MAIN ROAD P483 O KIRKLANDS STREET, TURN INTO VOORT TURN: SAME AS FORWARD ROUTERESTR II SECTION C, D & F PASS MAKHANYA EMA TO ALLEN STREET LEFT INTO KIRKLAND S VCASTLE TAXI RANK.RETURN: SAME AS F ROM.C. FROM OSIZWENI SECTION C, D & I IVINI, XOLANI TOWARDS EMPOMPINI AND LEFT INTO HARDING STREET, RIGHT INTO AND, TURNRIGHT INTO VOORTREKKER ST VARD ROUTERESTRICTION TO AND FROM. A, AND JOIN P483, TURN RIGHT INTO ASIPI ROWICK STREET, LEFT INTO MURCHISON S VCASTLE TAXI RANK. RETURN:SAME AS F ROM.E. FROM MNDOZO VIA DICKS, J OIN F WESSELS STREET, TURN RIGHT INTO FAR D MURCHISON STREET, TURN RIGHT INTO TURN:SAME AS FORWARD ROUTE. RESTF	JOIN I REKK ICTIOI FOUR STREE ORWA F EMA JOIN F ALLEN D.FRC HEPE STREE ORWA P483,T RADA VOOF RICTIO	N11 TURN RIGHT INTO ER STREET INTO NEV N: NO RESTRICTION T , JAKKALSPAN AND JG T,TURN RIGHT INTO N RD ROUTE.RESTRIC THANGINI,EMAROME 2483, TURN RIGHT INTO I STREET, LEFT INTO INTO NEWCASTLE T OM OSIZWENI SECTIO ROAD,ALBERT WESS T,TURN RIGHT INTO N RD ROUTE,RESTRIC URN RIGHT INTO ASII Y STREET ,RIGHT INT RTREKKER STREET IN N: NO RESTRICTION	O ALLEN STREET TURN VCASTLE TAXI TO AND FROM.B. FROM DIN P483 TURN N11,TURN /OORTREKKER STREET TION: NO RESTRICTION NI, ESITOLO, TO HARDWICK AXI RANK. RETURN:SAME N C,D &F PASS KHUZANI, ELS ROAD,TURN RIGHT /OORTREKKER STREET TION:NO RESTRICTION PHEPHE ROAD ,INTO TO HARDWICK STREET, NTO NEWCASTLE TAXI TO AND FROM.
12.4	STREET, VOLKRUS	FROM NEWCASTLE TERMINUS TAXI RANK FURN LEFT INTO ALLEN STREET,INTO P35 ST,PASS AMERSFORT ENTR WITH N11 RO/ TO ERMELO TAXI RANK	4T,INΤ	O N11-4, PASS CHARL	ESTOWN, PASS
12.5	STREET, ROAD,TU ROAD,INT STILWATI VRYHEID	ENIFROM NEWCASTLE TAXI RANK,INTO VO FURN RIGHT TO ALLEN STREET VIA ARBO RN RIGHT TO P486 VIA BLAUCHBOSCH TO ERSECTION ENTER P41(R34),TURN LEFT ER BP GARAGE TO VRYHEID,TURN RIGHT ,PASS MELMOTH,TURN LEFT TO ENKWALI ENI MAIN ROAD,TURN RIGHT AT BOXER S	r Par ) Utre At Bl At Cf NI ND	K SURBURBS,TURN L ECHT,TURNRIGHT TO OOD RIVER ON P41(R ROSS ROADS TO PP52 UNDULU AREA,INTO F	EFT INTO N11 UTRECHT 233) AND R34 VIA 23(R34) VAI- 247(R34) INTO
12.6	VOORTEH PARK SU UTRECHT P34-3(R33 (R33) VIA	A FROM NEWCASTLE TAXI RANK,PROCEE KKER STREET,TURN LEFT TO KIRKLAND S RBURB,TURN LEFT TO N11 TURN RIGHT T ROAD INTERSECTION ENTER P41(R34),T 3),VIA STILLWATER BP GARAGE,TURNRIGI BHEKUZULU TOWNSHIP INTO P46(R69),VI CTION INTO P52-3 (R66),VIA MAGUDU,TUR	TREE O P48 URN L HT AT A LOU	T,TURN RIGHT TO ALI 6,VIA OSIZWENI TO U EFT AT BLOOD RIVEF CROSS ROAD BEFOF WSBURG,TURN LEFT	LEN STREET, VIA ARBOR TRECHT, TURN RIGHT TO R INTERSECTION INTO RE VRYHEID INTO P523 AT ROASD

``				
		<b>transport</b> Department: Transport Province of KwaZulu-Natal		GAZETTE LGKZNG63-2017- MAR REGION: ALL
12.7	TO KIRKL STREET, VOLKRUS M2,OFF T DEVILLIE ARK CITY COMMISS	AND STREET,TURN LEFT TO ALLI TURN LEFT TO ALLEN STREET,TU ST TURN LEFT INTO R23,PASS GR O HARROW,INTO ANDERSON,TUI RS,TURN LEFT INTO WANDERERS ' RANK, DEVILLIERS STREET,TUR	EWCASTLE TAXI RANK, JOIN VOOR EN STREET, TURN LEFT TO N11 TO RN LEFTTO N11 TO R23 UNTIL PIEN EYLINGSTRAD, BALFOUR, TURN RIC RN RIGHT TO RISSIK STREET, TURN S, INTO PARK CITY RANK.RETURN J N LEFT HARRISON STREET, TURN F SIMMOND STREET, INTO M2 EAST	TREKKER STREET,LEFT R23 UNTIL PIENAAR VAAR STREET IN GHT INTO N3,TURN INTO I RIGHT TO OUNEY,DEPART FROM RIGHT INTO
12.8	LEFT INT ROAD,TU STREET I	O MARRCHISON STREET,RIGHT II RN RIGHT TO R34 ROAD,TURN LE	IK IN NEWCASTLE TO JOIN VOORT NTO ALLEN STREET CONTINUE WIT FT AT BLLOD RIVER TO R34 ROAD NK AND RETURN OVER THE SAME O OF AT BLOOD RIVER ONLY.	TH N11,TURN RIGHT P483 INTO VRYHEID JOIN KERK
12.9	TURN LEI TO JOIN I	FT INTO MARCHISON STREET RIG P483 TURN RIGHT R34 TURN LEF1	M NEWCASTLE TAXI RANK JOIN VO GHT INTO ALLEN STREET,TURN LEF TAT BLOOD RIVER TO R34 TOWARI RSBURG TAXI RANK,RETURN OVE	T INTO N11 TURN RIGHT DS STILL WATER,FROM
12.10	MARCHIS P483,TUF TOWARD	ON STREET,RIGHT INTO ALLEN S RN RIGHT R34,TURN LEFT AT BLO S VRYHEID AND TURN RIGHT TO	E TAXI RANK JOIN VOORTREKKER TREET,TURN LEFT INTO N11,TURN OD RIVER TO R34 TOWARDS STILL JOIN MEMOTH ROAD UNTIL INTO U RETURN ALONG THE SAME ROUTE	I RIGHT TO JOIN WATER CONTINUE LUNDI TURN OFF
12.11	EMPOMP MNDOZO KWACELI FORWAR MAKHANI STOP,ZIM SAME AS &E VIA TO P483 RO/ RETURN: OSIZWEN MNDOZO	INI JOIN P483 ROAD VIA KUBÉKA SCHOOL KHUMALO STAND, ESIT E STOP VIA EITHER WHITE CITY E D ROUTE RESTRICTION: NO RES YA,EMA FOUR P483 ROAD VIA EN IBUTB AREA VIA EITHER WHITE C FORWARD ROUTE. RESTRICTION DP RANK,EMATHANGINI,EMAROM AD TO DICK TURN OFF MNDOZO E SAME AS FORWARD ROUTE.RES II SECTION C,D &E VIA KHUZANI,M BUS STOP ZIMBUTHU AREA,KWA	OM OSIZWENI SECTION C,D&E VIA STAND ESHLAHLENI JACKALASPAN ESHINI, RAUTMANS DAIRY STOP, Z MADALENI TO UTRECHT TAXI RAN FRICTION TO AND FROM(B) FROM ( YONINI STOP,EMASANGWENI STOF ITY OR EMADELENI UNTIL UTRECH I: NO RESTRICTION TO AND FROM ENI ESITOLO ESIBOMVU XOLANI TO SUS STOP TO MADELENI UNTIL UTR TRICTION: NO RESTRICTION TO AN IANZANA & JOIN MAIN ROAD TO P4 (CELE STOP VIA WHITE CITY OR EM DUTE.RESTRICTION: NORESTRICTIO	N, DICKS TURN OFF IMBUTHU AREA STOP, K. RETURN AS SAME AS DSIZWENI SECTION VIA DICKS BUS IT TAXI RANK.RETURN: .(C) FROM OSIZWENI C, D DWARDS EMPOMPINI VIA RECHT TAXI RANK. ND FROM.(D)FROM 83 DICKS TURN OFF MADELENI UNTIL UTRECHT
12.12	VOORTRI TO N11, F STREET I TURN LEI	KKER STREET,TURN LEFT TO KIR PASS CHARLESTORM, INTO LANG NTO R543,PASS VUKUZAKHE TOV FT TO KRUGER STREET INTO R54 IEF,TURN RIGHT TO ZUIDEND STI	TLE TAXI RANK, INTO TERMINUS S KLAND STREET,TURN LEFT TO ALL SNEK STREET AT VOLKRUST,TURN VNSHIP INTO VAN REBECK STREE 3, PASS DURKERS DORP (MAPOLA REET,TURN LEFT INTO WESTEND S	EN STREET, TURN LEFT NRIGHT AT DE KOCK TAT WAKKERSTROOM, NINTO KERK STREET AT
12.13	STREET,		TAXI RANK VOORTREKKER STREE O N11, BYPASS LADYSMITH, ESTCO T PINETOWN.	
12.14	N11, BYP	ASS DANHAUSER TO DUNDEE TA	( INTO VOORTREKKER SRTEET, TU XI RANK AND RETURN. NO PICKING DROPPING OFF EN ROUTE ON RET	G UP EN ROUTE ON
12.15	N11,TO L	ADYSMITH TAXI RANK AND RETUI	ANK INTO VOORTREKKER STREET RN WITH PASSENGER VIA SAME RO NG UP OR DROPING OFF EN ROUT	OUTE.NO PICKING UP EN
12.16	STREET, MOOIRIV PICKING	TURN ALLEN STREET TAKE N11 B ER,HOWICK TO PITERMARITZBUF	LE TAXI INTO VOORTREKKER STRI YPASS LADYSMITH,ESTCOURT TO G AND RETURN WITH PASSENGEF RNEY,NO PICKING UP OR DROPPII	N3 BYPASS RS VIA SAME ROUTE.NO

	transport         Department:         Transport         Province of KwaZulu-Natal	GAZETTE LGKZNG63-2017- MAR REGION: ALL
12.17	SIZWE TAXI RANK NEWCASTLE INTO VOORTREKKER STREET, TURN L LEFT INTO ALLEN STREET INTO N11 R23 VOLKRUS UNTIL PIENAAR STI AGAIN PASSING GREYLINGSTAD, TURN RIGHT INTO R51 PASSING BAL INTO SECOND STREET THEN TO LONG DISTANCE TAXI AT MODEL TRA ON THE SAME ROUTE.NO PICKING UP EN ROUTE ON FORWARD JOUR NO PICKING UP OR DROPPING OFF EN ROUTE ON RETURN JOURNEY.	REET, THEN LEFT INTO R23 FOUR NIGEL UP TO SPRINGS ANSFER CENTRE AND RETURN NEY
12.18	NEWCASTLE TO JOHANNESBURG. FROM NEWCASTLE TAXI RANK, JOIN VOORTREKKER STREET, LEFT TO TO ALLEN STREET, TURN LEFT TO N11 TO R23 UNTIL PIENAAR STREET STREET, TURN LEFTTO N11 TO R23 UNTIL PIENAAR STREET IN VOLKRI GREYLINGSTRAD, BALFOUR, TURN RIGHT INTO N3, TURN INTO M2, OFF ANDERSON, TURN RIGHT TO RISSIK STREET, TURN RIGHT TO DEVILLIE WANDERERS, INTO PARK CITY RANK.	I, TURN LEFT TO ALLEN UST TURN LEFT INTO R23, PASS TO HARROW, INTO
	RETURN: FROM PARK CITY RANK, DEVILLIERS STREET, TURN LEFT HA INTO COMMISSIONER STREET, TURN LEFT INTO SIMMOND STREET, INT CONTINUE WITH SAME ROUTE.NEWCASTLE.	
12.19	NEWCASTLE TO ULUNDI. FROM NEWCASTLE TAXI RANK JOIN VOORTREKKER STREET, TURN LE STREET, RIGHT INTO ALLEN STREET, TURN LEFT INTO N11, TURN RIGH R34, TURN LEFT AT BLOOD RIVER TO R34 TOWARDS STILL WATER COI TURN RIGHT TO JOIN MEMOTH ROAD UNTIL INTO ULUNDI TURN OFF P RANK AND RETURN ALONG THE SAME ROUTE.	T TO JOIN P483,TURN RIGHT NTINUE TOWARDS VRYHEID AND

	transport		GAZETTE
9	Department: Transport		LGKZNG63-2017- MAR
~	Province of KwaZulu-Natal		REGION: ALL
1)	Application Number: APP0086125	2)	Gazette Number: LGKZNG63-2017-MAR
3)	Applicant: DP KUNENE ID NO. 6708140238082 Association: ST WENDOLINS KLAARWATER TAXI OWNERS ASS.	4)	Applicant Address: 728 ST WENDOLINS RD ST WENDOLINS, PINETOWN KWA ZULU NATAL 3609
5)	Existing Licence Holder: NOT APPLICABLE ID NO. NOT APPLICABLE	6)	Existing Licence Holder Address: NOT APPLICABLE
7)	Type of application: NEW OPERATING LICENCE	8)	Operating Licence Number: NOTAVAILABLE
9)	Vehicle Type: MINIBUS TAXI	10)	1 X 9-16 (SEATED) + 0 (STANDING)
11)	Region: DURBAN WEST		
12.1	ST WENDOLINS TO DURBAN		
	<ul> <li>2.1 FROM APPROVED TAXI RANK IN ST WENDOLI RIGHT INTO N3 TURN LEFT INTO OLD DUCHT RO/ SERVICE ROAD BEHIND ENGLISH MARKET, RIGH RETURN.</li> <li>2.2 FROM ST WENDOLINS TAXI RANK ALONG KLA M1 (RICHMOND ROAD) TURN RIGHT INTO N3 TUR STREET TURN RIGHT INTO SOLDIERS WAY, RIGH STREET, TURN LEFT INTO LEOPOLD STREET, LEI MARKET, RIGHT INTO WARWICK AVENUE RANK N WENDOLINS TAXI RANK.</li> <li>2.3 FROM ST WENDOLINS TAXI RANK ALONG KLA</li> </ul>	AD, TUR T INTO N ARWAT RN LEFT IT INTO FT MARI NO.107 A	N RIGHT INTO MARKET ROAD, RIGHT INTO NARWICK AVENUE RANK NO.107 AND ER ROAD TO KLAARWATER, TURN LEFT INTO INTO OLD DUTCH ROAD, JOINING ALICE PINE STREET, TURN RIGHT INTO RUSSEL KET ROAD, RIGHT SERVICE ROAD TO ENGLISH IND BACK TO KLAARWATER AND ST
	2.4 FROM ST WENDOLINS TAXI RANK ALONG KEA RIGHT MARKET ROAD, TURN LEFT M1 TURN R RIGHT MARKET ROAD, RIGHT SERVICE ROAD BE PLACE PROCEED TO TAXI RANK NO.107 AND BAC 2.4 FROM ST WENDOLINS TAXI RANK TO WELBEI RIGHT INTO THORNTREE AVENUE JOINING SAVA HANS DETTMAN HIGHWAY (M34) INTO LIMPUS RO RIGHT INTO STAPLETON ROAD, TURN RIGHT M13 ROAD, RIGHT MARKET ROAD, RIGHT SERVICE RO AVENUE TAXI RANK NO.107 AND BACK TO WELBE	RIGHT IN HIND EN CK TO LU DATCH V NNA DR DAD, LEI 3, TURN DAD BEI	TO N3, TURN LEFT INTO OLD DUTCH ROAD, IGLISH MARKET, TURN LEFT INTO WARWICK JGANDA AND ST WENDOLINS TAXI RANK. VEST INTO DERMAT ROAD TO LUGANDA TURN IVE, TURN RIGHT INTO M1, TURN LEFT INTO FT INTO (M5) UNDERWOOD ROAD, TURN LEFT INTO N3, TURN LEFT INTO OLD DUTCH IND ENGLISH MARKET, RIGHT INTO WARWICK
12.2	FROM ST WENDOLINS TAXI RANK TO WELBEDAT THORNTREE AVENUE JOINING SAVANNA DRIVE, LEFT INTO SOUTH COAST ROAD (R102) TURN LEI STREET, TURN LEFT INTO BALFOUR ROAD INTO DURBAN, TURN LEFT INTO SMITH STREET, TURN WARWICK AVENUE AND RETURN TO ST WENDOL	TURN R FT INTO JACOBS RIGHT	IGHT INTO M1 (HIGGINSON HIGHWAY), TURN BARRIER LANE, TURN LEFT INTO QUALITY ROAD, TURN RIGHT INTO M4 PROCEED TO INTO WARWICK AVENUE TAXI RANK NO.107
12.3	ST WENDOLINS TO ISIPINGO		
	FROM ST WENDOLINS TAXI RANK TO WELBEDAC THORNTREE AVENUE JOINING SAVANNA DRIVE, LEFT INTO SOUTH COAST ROAD (R102) TURN LEI MAIN ROAD (M35), RIGHT ALEXANDER AVENUE IN AND ST WENDOLINS TAXI RANK.	TURN R FT INTO	IGHT INTO M1 (HIGGINSON HIGHWAY), TURN PRINCE MCWAYIZENI DRIVE, LEFT INTO OLD



		transport Department:		GAZET LGKZNG63-201	
4		Transport <b>Province of KwaZulu-Natal</b>		MAR REGION: ALL	
4	Annliestion			Gazette Number: LGKZNG63-2017-M	
1) 3)		Number: APP0086126	2) 4)		AR
3)	Applicant: D ID NO. 6708 Association OWNERS AS	140238082 : ST WENDOLINS KLAARWATER TAXI	4)	Applicant Address: P.O.BOX 11308 MARIANHILL KWA-ZULU NATAL 3609	
5)		ence Holder: NOT APPLICABLE APPLICABLE	6)	Existing Licence Holder Address: NOT APPLICABLE	
7)	Type of app	lication: NEW OPERATING LICENCE	8)	Operating Licence Number: NOTAVA	AILABLE
9)	Vehicle Type	e: MINIBUS TAXI	10)	1 X 9-16 (SEATED) + 0 (STANDING)	
11)					
12.1	ST WEND	OOLINS TO DURBAN			
	RIGHT IN SERVICE RETURN 2.2 FROM M1 (RICH STREET, STREET, MARKET WENDOL 2.3 FROM LEFT INT RIGHT M PLACE P	A APPROVED TAXI RANK IN ST WENDOLINS TO N3 TURN LEFT INTO OLD DUCHT ROAD ROAD BEHIND ENGLISH MARKET, RIGHT I ST WENDOLINS TAXI RANK ALONG KLAAI MOND ROAD) TURN RIGHT INTO N3 TURN TURN RIGHT INTO SOLDIERS WAY, RIGHT TURN LEFT INTO LEOPOLD STREET, LEFT , RIGHT INTO WARWICK AVENUE RANK NO INS TAXI RANK. ST WENDOLINS TAXI RANK ALONG KLAAI O INTAKE ROAD, TURN LEFT M1 TURN RIG ARKET ROAD, RIGHT SERVICE ROAD BEHI ROCEED TO TAXI RANK NO.107 AND BACK I ST WENDOLINS TAXI RANK TO WELBEDA	), TUR INTO N RWAT LEFT INTO MARI 0.107 A RWAT GHT IN ND EN TO LU	N RIGHT INTO MARKET ROAD, RIGHT WARWICK AVENUE RANK NO.107 AND ER ROAD TO KLAARWATER, TURN LE INTO OLD DUTCH ROAD, JOINING AL PINE STREET, TURN RIGHT INTO RUS KET ROAD, RIGHT SERVICE ROAD TO ND BACK TO KLAARWATER AND ST ER ROAD, DERMAT ROAD TO LUGAN TO N3, TURN LEFT INTO OLD DUTCH NGLISH MARKET, TURN LEFT INTO W JGANDA AND ST WENDOLINS TAXI R	Í INTO D EFT INTO ICE SSEL ) ENGLISH DA, TURN ROAD, ARWICK ANK.
	RIGHT IN HANS DE RIGHT IN ROAD, R	ITO THORNTREE AVENUE JOINING SAVANI TTO THORNTREE AVENUE JOINING SAVANI TTMAN HIGHWAY (M34) INTO LIMPUS ROA ITO STAPLETON ROAD, TURN RIGHT M13, IGHT MARKET ROAD, RIGHT SERVICE ROA TAXI RANK NO.107 AND BACK TO WELBED	NA DR ID, LEI TURN ID BEH	RIVE, TURN RIGHT INTO M1, TURN LEI FT INTO (M5) UNDERWOOD ROAD, TU LEFT INTO N3, TURN LEFT INTO OLD HIND ENGLISH MARKET, RIGHT INTO	FT INTO JRN DUTCH WARWICK
12.2	THORNT LEFT INT STREET, DURBAN	WENDOLINS TAXI RANK TO WELBEDATCH REE AVENUE JOINING SAVANNA DRIVE, TU O SOUTH COAST ROAD (R102) TURN LEFT TURN LEFT INTO BALFOUR ROAD INTO JA , TURN LEFT INTO SMITH STREET, TURN R K AVENUE AND RETURN TO ST WENDOLIN	JRN R INTO COBS	IGHT INTO M1 (HIGGINSON HIGHWA) BARRIER LANE, TURN LEFT INTO QU ROAD, TURN RIGHT INTO M4 PROCE INTO WARWICK AVENUE TAXI RANK	Y), TURN JALITY EED TO
12.3	ST WEND	OOLINS TO ISIPINGO			
	THORNT LEFT INT MAIN RO	WENDOLINS TAXI RANK TO WELBEDACTH REE AVENUE JOINING SAVANNA DRIVE, TU O SOUTH COAST ROAD (R102) TURN LEFT AD (M35), RIGHT ALEXANDER AVENUE INT WENDOLINS TAXI RANK.	JRN R INTO	IGHT INTO M1 (HIGGINSON HIGHWA) PRINCE MCWAYIZENI DRIVE, LEFT II	(), TURN NTO OLD



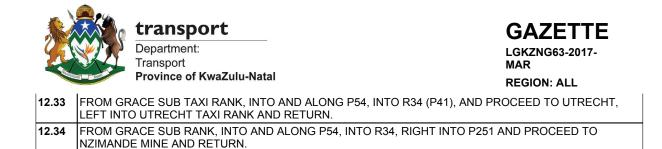
	transport         Department:         Transport         Province of KwaZulu-Natal		GAZETTE LGKZNG63-2017- MAR
1)	Application Number: APP0086136	2)	REGION: ALL Gazette Number: LGKZNG63-2017-MAR
3)	Application Number: APP0080136 Applicant: MS KHANYILE ID NO. 6108225567085 Association: NQUTHU DISTRICT PIONEERS TAXI ASSOC.	2) 4)	Applicant Address: P O BOX 944 NQUTHU KWAZULU-NATAL
5)	Existing Licence Holder: NOT APPLICABLE ID NO. NOT APPLICABLE	6)	3135 Existing Licence Holder Address: NOT APPLICABLE
7)	Type of application: NEW OPERATING LICENCE	8)	Operating Licence Number: NOTAVAILABLE
9)	Vehicle Type: MINIBUS	10)	1 X 15 (SEATED) + 0 (STANDING)
11)	Region: UMZINYATHI		
12.1	FROM NQUTHU TAXI RANK R66 PROCEED TO MNY DUNDEE ALONG VICTORIA STREET, INTO KAREL L BY PASS NEWCASTLE AND PROCEEDING THROUG PIENAAR STREET (R543) INTO AND ALONG R23 TO ALONG BOTHA STREET, LOMBARD STREET, KROG AND BALFOUR TOWARDS HEIDELBERG, TURN RIG TAXI RANK AND PROCEED INTO AND ALONG N17 T PROCEED DIRECT TO M2 INTO AND ALONG N12, PI RETURN INTO NQUTHU ALONG THE FORWARD RO	ANDM GH VOI STAN STRE HT IN O GEI EASE	AN, JOINING R68, RIGHT INTO AND LONG N11, LKRUST ALONG JOUBERT STREET INTO DAN DERTON, PASSING THROUGH STANDERTON, ET INTO R23 BY PASSING GREYLINGSTAD TO N3, PROCEED DIRECT INTO VOSLOORUS RMISTON TAXI RANK, OFF LOADING ONLY AND ROAD INTO BARA CITY TAXI RANK AND
12.2	FROM NQUTU TAXI RANK INTO R34 TO BLOODRIVE PROCEED AS IN ROUTE 1 ABOVE.	ER, BY	PASSING UTRECHT, RIGHT INTO N11 AND
12.3	FROM NQUTHU TAXI RANK INTO AND ALONG R68 T THROUGH MELMOTH, RIGHT INTO R66 PASSING TI INTO R102 TO NGINGINDLOVU AND PROCEED TO S STANGER AND TO N2,RIGHT INTO R1020/N2 AND P UMNGENI ROAD (R102) SETTING DOWN AT DURBA INTO SOLDIERS WAY, RIGHT INTO LEOPOLD STRE STREET,RIGHT INTO WARWICK AVENUE, INTO UNI WARWICK AVENUE, RIGHT INTO ALICE STREET, LE ROAD AND RETURN TO NQUTHU ALONG THE FOR	HROU STANG ROCE N STA ET, LE VERSI EFT IN	GH ESHOWE, PROCEED ALONG R66,RIGHT GER ALONG R102,PASSING THROUGH ED DIRECT TO DURBAN INTO R102 INTO TION AND PROCEED ALONG UMNGENI ROAD FT INTO MARKET STREET,RIGHT INTO SMITH TY AVENUE TAXI RANK AND RETURN ALONG TO ALBERT STREET,RIGHT INTO UMNGENI
12.4	FROM NQUTHU TAXI RANK ALONG THE SAME ROU KWALINI TURN LEFT INTO AND ALONG R34,WHICH EMPANGENI TAXI RANK AND RETURN THE FORWA	BECC	MES MAIN ROAD AND PROCEED DIRECT TO
12.5	FROM NQUTHU TAXI RANK, INTO P36/2 INTO R68,L SMITH STREET INTO DUNDEE TAXI RANK AND RET REVERSE.		
12.6	FROM NQUTHU TAXI RANK TO NONDWENI TAXI RA THE FORWARD ROUTE IN REVERSE.(PICKING UP A		
12.7	· · · · · · · · · · · · · · · · · · ·	48(P59 R34 Al	9-4) AND PROCEED TO MONDLO - VRYHEID ND PROCEED INTO AND ALONG EAST
12.8	FROM NQUTHU TAXI RANK TO ULUNDI TAXI RANK R68, TURN LEFT TO GRAVEL ROAD P432 DOWN TO RIGHT INTO AND R34,LEFT INTO AND ALONG R66 I PASSENGERS ALONG THE FORWARD ROUTE IN R	A T-JI NTO U	JNCTION FROM VRYHEID TO MELMOTH (R34) ILUNDI TAXI RANK AND RETURN WITH SOME
12.9	FROM NQUTHU TAXI RANK,INTO AND ALONG P36/1 THROUGH DUNDEE ALONG VICTORIA STREET,INT PROCEED ALONG R68,BYPASSING GLENCOE.LEFT ROBOT,TURN LEFT INTO ILLING ROAD,AND PROCE ALONG THE FORWARDS ROUTE IN REVERSE	O`KAŔ F INTO	EL LANDMAN STREET, JOINING R68 AND ALONG N11-2 TO LADYSMITH AT THE FIRST



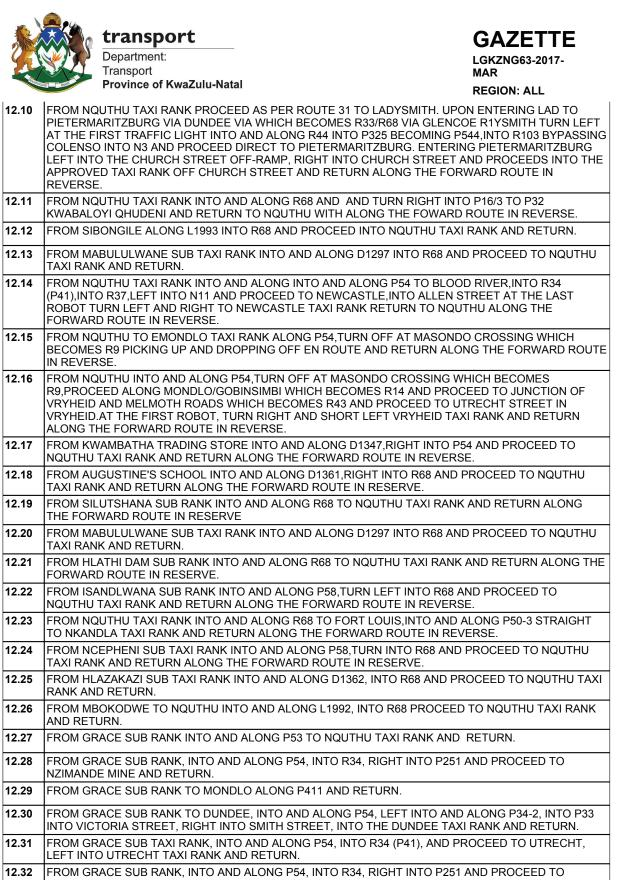
## transport Department: Transport



		Department: Transport		LGKZNG63-2017- MAR
- Constant	NULL I	Province of KwaZulu-Natal		REGION: ALL
12.10	PIETERM AT THE F COLENSC LEFT INT	UTHU TAXI RANK PROCEED AS PER ROUTE ARITZBURG VIA DUNDEE VIA WHICH BECOME RST TRAFFIC LIGHT INTO AND ALONG R44 IN INTO N3 AND PROCEED DIRECT TO PIETERI THE CHURCH STREET OFF-RAMP, RIGHT IN D TAXI RANK OFF CHURCH STREET AND RE	ES R33/R68 VIA GLENCC ITO P325 BECOMING P5 MARITZBURG. ENTERIN ITO CHURCH STREET A	E R1YSMITH TURN LEFT 44,INTO R103 BYPASSING G PIETERMARITZBURG ND PROCEEDS INTO THE
12.11		UTHU TAXI RANK INTO AND ALONG R68 AND )YI QHUDENI AND RETURN TO NQUTHU WITH		
12.12	FROM SIE	SONGILE ALONG L1993 INTO R68 AND PROCE	ED INTO NQUTHU TAXI	RANK AND RETURN.
12.13		BULULWANE SUB TAXI RANK INTO AND ALOI K AND RETURN.	NG D1297 INTO R68 AND	PROCEED TO NQUTHU
12.14	(P41),INT ROBOT T	UTHU TAXI RANK INTO AND ALONG INTO ANI D R37,LEFT INTO N11 AND PROCEED TO NEW JRN LEFT AND RIGHT TO NEWCASTLE TAXI F D ROUTE IN REVERSE.	CASTLE, INTO ALLEN ST	REET AT THE LAST
12.15		UTHU TO EMONDLO TAXI RANK ALONG P54, S R9 PICKING UP AND DROPPING OFF EN RO SE.		
12.16	R9,PROC VRYHEID VRYHEID	UTHU INTO AND ALONG P54,TURN OFF AT M EED ALONG MONDLO/GOBINSIMBI WHICH BE AND MELMOTH ROADS WHICH BECOMES R4 AT THE FIRST ROBOT, TURN RIGHT AND SHO HE FORWARD ROUTE IN REVERSE.	COMES R14 AND PROC 3 AND PROCEED TO UT	EED TO JUNCTION OF RECHT STREET IN
12.17		AMBATHA TRADING STORE INTO AND ALONG TAXI RANK AND RETURN ALONG THE FORWA		
12.18		GUSTINE'S SCHOOL INTO AND ALONG D1361 K AND RETURN ALONG THE FORWARD ROUT		ROCEED TO NQUTHU
12.19		UTSHANA SUB RANK INTO AND ALONG R68 1 NARD ROUTE IN RESERVE	O NQUTHU TAXI RANK	AND RETURN ALONG
12.20	-	BULULWANE SUB TAXI RANK INTO AND ALOI K AND RETURN.	NG D1297 INTO R68 AND	PROCEED TO NQUTHU
12.21		ATHI DAM SUB RANK INTO AND ALONG R68 T D ROUTE IN RESERVE.	O NQUTHU TAXI RANK /	AND RETURN ALONG THE
12.22		NDLWANA SUB RANK INTO AND ALONG P58, TAXI RANK AND RETURN ALONG THE FORWA		
12.23	TO NKAN	UTHU TAXI RANK INTO AND ALONG R68 TO F DLA TAXI RANK AND RETURN ALONG THE FO	RWARD ROUTE IN REVE	ERSE.
	TAXI RAN	EPHENI SUB TAXI RANK INTO AND ALONG P5 K AND RETURN ALONG THE FORWARD ROUT	E IN RESERVE.	
12.25	-	AZAKAZI SUB TAXI RANK INTO AND ALONG D D RETURN.	1362, INTO R68 AND PR	DCEED TO NQUTHU TAXI
12.26	FROM ME AND RET	OKODWE TO NQUTHU INTO AND ALONG L199 JRN.	92, INTO R68 PROCEED	TO NQUTHU TAXI RANK
12.27	FROM GF	ACE SUB RANK INTO AND ALONG P53 TO NQ	UTHU TAXI RANK AND	RETURN.
12.28		ACE SUB RANK, INTO AND ALONG P54, INTO E MINE AND RETURN.	R34, RIGHT INTO P251 A	AND PROCEED TO
12.29	FROM GF	ACE SUB RANK TO MONDLO ALONG P411 AN	D RETURN.	
12.30	INTO VIC	ACE SUB RANK TO DUNDEE, INTO AND ALON FORIA STREET, RIGHT INTO SMITH STREET, I	NTO THE DUNDEE TAXI	RANK AND RETURN.
12.31	KERK –CI	ACE SUB RANK TO VRYHEID, INTO AND ALOI IURCH STREET, TO THE VRYHEID TAXI RANK	AND RETURN,	
40.00		ACE OUR DANK TO KINGOLEV, INTO AND ALC		

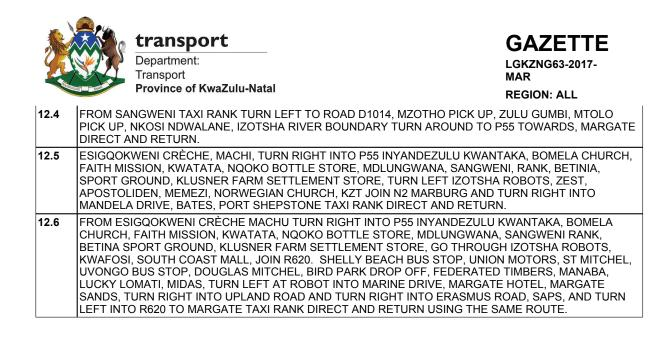


		<b>transport</b> Department: Transport Province of KwaZulu-Natal			GAZETTE LGKZNG63-2017- MAR REGION: ALL
1)	Application I	Number: APP0086137	2)	Gazette Number: LGK	ZNG63-2017-MAR
3)	Applicant: JE ID NO. 65121 Association: ASSOC.		4)	<b>Applicant Address:</b> P.O. BOX 436 NQUTHU KWAZULU-NATAL	
	Existing Lice ID NO. NOT A	ence Holder: NOT APPLICABLE APPLICABLE	6)	3135 <b>Existing Licence Hold</b> NOT APPLICABLE	ler Address:
7)	Type of appl	ication: NEW OPERATING LICENCE	8)	Operating Licence Nu	mber: NOTAVAILABLE
9)	Vehicle Type	: MINIBUS	10)	1 X 15 (SEATED) + 0 (	STANDING)
11)	Region: UMZ	INYATHI			
12.1	DUNDEE BY PASS PIENAAR ALONG B AND BALF TAXI RAN PROCEEI	UTHU TAXI RANK R66 PROCEED TO MNYA ALONG VICTORIA STREET, INTO KAREL LA NEWCASTLE AND PROCEEDING THROUGI STREET (R543) INTO AND ALONG R23 TO OTHA STREET, LOMBARD STREET, KROG FOUR TOWARDS HEIDELBERG, TURN RIGH K AND PROCEED INTO AND ALONG N17 TO D DIRECT TO M2 INTO AND ALONG N12, PE INTO NQUTHU ALONG THE FORWARD ROU	ANDM, H VOL STANI STRE HT INT O GEF EASE F	AN, JOINING R68, RIGH KRUST ALONG JOUBE DERTON,PASSING THF ET INTO R23 BY PASSI O N3, PROCEED DIRE RMISTON TAXI RANK, C ROAD INTO BARA CITY	IT INTO AND LONG N11, RT STREET INTO DAN ROUGH STANDERTON, NG GREYLINGSTAD CT INTO VOSLOORUS DFF LOADING ONLY AND
12.2		QUTU TAXI RANK INTO R34 TO BLOODRIVE D AS IN ROUTE 1 ABOVE.	R, BYI	PASSING UTRECHT, RI	GHT INTO N11 AND
12.3	THROUGI INTO R10 STANGEF UMNGEN INTO SOL STREET,F WARWICI	2017HU TAXI RANK INTO AND ALONG R68 T H MELMOTH, RIGHT INTO R66 PASSING TH 2 TO NGINGINDLOVU AND PROCEED TO S R AND TO N2, RIGHT INTO R1020/N2 AND PF I ROAD (R102) SETTING DOWN AT DURBAN DIERS WAY, RIGHT INTO LEOPOLD STREE RIGHT INTO WARWICK AVENUE, INTO UNIN A AVENUE, RIGHT INTO ALICE STREET, LEI D RETURN TO NQUTHU ALONG THE FORW	IROU( TANG ROCE N STA ET, LE /ERSI FT IN	GH ESHOWE, PROCEEI ER ALONG R102,PASS ED DIRECT TO DURBAI TION AND PROCEED A FT INTO MARKET STRE TY AVENUE TAXI RANK TO ALBERT STREET,RI	D ALONG R66,RIGHT ING THROUGH N INTO R102 INTO LONG UMNGENI ROAD EET,RIGHT INTO SMITH ( AND RETURN ALONG
12.4	KWALINI	QUTHU TAXI RANK ALONG THE SAME ROU TURN LEFT INTO AND ALONG R34,WHICH I ENI TAXI RANK AND RETURN THE FORWAR	BECO	MES MAIN ROAD AND	
12.5		QUTHU TAXI RANK, INTO P36/2 INTO R68,LE REET INTO DUNDEE TAXI RANK AND RETU E.			
12.6		QUTHU TAXI RANK TO NONDWENI TAXI RAI WARD ROUTE IN REVERSE.(PICKING UP A			
12.7	ROAD CR STREET, L	NDWENI INTO ALONG P63-2,LEFT INTO R4 OSSING WHICH IS R17, TURN LEFT INTO F LEFT INTO CHURCH STREET AND TURN LE D ROUTE IN RESERVE.	R34 AN	ID PROCEED INTO ANI	D ALONG EAST
12.8	R68,TURN RIGHT IN	RUTHU TAXI RANK TO ULUNDI TAXI RANK F N LEFT TO GRAVEL ROAD P432 DOWN TO / TO AND R34,LEFT INTO AND ALONG R66 IN GERS ALONG THE FORWARD ROUTE IN RE	A T-JL NTO U	INCTION FROM VRYHE	ID TO MELMOTH (R34)
12.9	THROUGI PROCEEI ROBOT,T	QUTHU TAXI RANK,INTO AND ALONG P36/1 H DUNDEE ALONG VICTORIA STREET,INTC D ALONG R68,BYPASSING GLENCOE.LEFT URN LEFT INTO ILLING ROAD,AND PROCE HE FORWARDS ROUTE IN REVERSE	Ì KAŔ INTO	EL LANDMAN STREET, ALONG N11-2 TO LADY	JOINING R68 AND /SMITH.AT THE FIRST



		<b>transport</b> Department: Transport Province of KwaZulu-Natal		GAZETTE LGKZNG63-2017- MAR REGION: ALL
1)	Application N	Number: APP0086142	2)	Gazette Number: LGKZNG63-2017-MAR
3)	Applicant: TI ID NO. 68040 Association:		4)	Applicant Address: P.O BOX 1313 VRYHEID 3100
5)	Existing Lice ID NO. NOT A	nce Holder: NOT APPLICABLE APPLICABLE	6)	Existing Licence Holder Address: NOT APPLICABLE
7)	Type of appli	ication: NEW OPERATING LICENCE	8)	Operating Licence Number: NOTAVAILABLE
9)	Vehicle Type	: METERED TAXI	10)	1 X 0-8 (SEATED) + 0 (STANDING)
11)	Region: UMZ			
12.1	from no 43	342 bhekuzulu new stands (Vryheid) to p	oints within	50 kilometer radius.

		transport         Department:         Transport         Province of KwaZulu-Natal		GAZETTE LGKZNG63-2017- MAR REGION: ALL
1)	Application	Number: APP0086158	2)	Gazette Number: LGKZNG63-2017-MAR
3)		EM ZONDO 1085360085 n: NYANDEZULU TAXI ASSOCIATION	4)	Applicant Address: P.O BOX 43 IZOTSHA 4240
5)		cence Holder: NOT APPLICABLE APPLICABLE	6)	Existing Licence Holder Address: NOT APPLICABLE
7)	Type of ap	blication: NEW OPERATING LICENCE	8)	Operating Licence Number: NOTAVAILABLE
9)	Vehicle Typ	be: MINIBUS	10)	1 X 15 (SEATED) + 0 (STANDING)
11)	Region: UG	SU-OGWINI		
12.1	GUGUL	ETHU TO PORTSHEPSTONE.		
	FARM. BOTTLE SETTLE CHURC	JLETHU D916, OKHALWENI, MADLALA, RAIL NYANDEZULU RANK, KWANTAKA, BOMELA STORE, MDLUNGWANA, SANGWENI RANK MENT STORE, TURN LEFT IZOTSHA ROBOT H, KZT, JOIN N2 MARBURG AND TURN RIGH TURN LEFT ROBOTS AND RIGHT INTO POR	CHUR , BETE S, ZES IT MAN	CH, FAITH CHURCH, KWATATA, NQOKO NIA, SPORT GROUND, FLUSNER FARM ST, APOSTODEN, MEMEZI, NORWEGIAN NDELA DRIVE GATES, PORT NATAL, TAJ
	(THESE	ARE PICKING AND DROPPINGS).		
	ALTERN	IATIVE 1.		
	TURN LI MCHUN PICKUP	EFT AT PLANGWENI, MATHANGE, MADLALA	, MAN FARM,	NYANDEZULU TAXI RANK, PROCEED WITH
	ALTERN	IATIVE 2.		
	MAFU, MADWA	ETHU D916 OKHALWENI SPORT GROUNDS, NO1. THINGWANA BRIDGE, MADWALENI, MZ LENI, KWAMAFU NO.2, RAILWAY TRACKING RAPH 02.	INDLE	, KWA MAFU, NO. 1 THINGWANA BRIDGE,
	ALTERN	IATIVE 3.		
	KWANT ROBOT OSLO B MCARTI	AKA, BOMELA, KWATATA, ASSEMBLIES OF S P55, FOSI, TURN LEFT MYOLA, DRIVE INN EACH 01, OLSO BEACH 02, DAWN VIEW, SH HUR STREET REYNOLD STREET, DENNIS S SON MANDELA DRIVE INTO RIDER STREET	GOD, , MC D IP WR HEPS	ONALD FARM, NASH GARAGE, BOBOYI RIVER,
12.2	NYANDI MAPHU BHULUN PROCEI PROCEI	EZULU TAXI RANK, MBUTHWENI, SHABENI, MULO, NKOMO, DLANGENI ESIKHALENI, ND NGA, THAFENI KWAHLONGWA, BHEQU, BRII ED TO PORT SHEPSTONE USING PARAGRA ED TO PORT SHEPSTONE TURN RIGHT TO E, MBELE MKHIZE, MATOTO TURN AROUND	UMEN DGE, I PH 01 KWAM	NSINGIZI SCHOOL D1055 BACK TO P55 DIRECT AND RETURN NYANDEZULU P55 AMTOLO STORE ROAD A2408, SHIBE TO
12.3	FARM, S CROSS UNION I DROP C	STAND PIPE, MSIKABA A2410, SANGWENI T/ ROBOTS P55, FOSI, SHELLY BEACH BUS S MOTORS, ST MIKES DROP OFF R620, UVON	AXI RA FOP, T GO BL	URN RIGHT AND JOIN R620. PICK & PAY,



		<b>transport</b> Department: Transport Province of KwaZulu-Natal		GAZETTE LGKZNG63-2017- MAR REGION: ALL
1)	Application N	lumber: APP0086182	2)	Gazette Number: LGKZNG63-2017-MAR
	Applicant: NI ID NO. 53082 Association:		4)	Applicant Address: P.O. BOX 520 PONGOLA
	Existing Lice ID NO. NOT A	nce Holder: NOT APPLICABLE APPLICABLE	6)	3170 Existing Licence Holder Address: NOT APPLICABLE
7)	Type of appli	cation: NEW OPERATING LICENCE	8)	Operating Licence Number: NOTAVAILABLE
9)	Vehicle Type	: MINIBUS	10)	1 X 15 (SEATED) + 0 (STANDING)
11)	Region: ZULU	JLAND		
12.1	FROM PO RETURN.	NGOLA TAXI RANK, TURN LEFT JOIN NAUI	DE ST	REET, TURN RIGHT TO ONVERWACHT AND
12.2	PONGOLA	A TO PONGOLA SUGAR MILL.		
		PONGOLA TAXI RANK, TURN LEFT JOIN N2 RETURN.	, PRC	CEED AND TURN RIGHT TO PONGOLA SUGAR
12.3	BOARDEF CROSSIN PROCEED	NGOLA TAXI RANK, JOIN N2 TO GOLELA C R POST AND RETURN TO THE CROSSING, G (JOZINI TURN OFF), TURN LEFT JOINING D TO KWASKIIEMELELE CROSS, TURN RIG NASE TAXI RANK AND RETURN.	TURN G JOZI	LEFT JOIN N2, PROCEED TO INKONKONI NI ROAD AND PROCEED TO JOZINI TOWN,
12.4	PONGOLA	A TO NONGOMA.		
				RIGHT INTO R66, PROCEED TO MAGUDU ED INTO ULUNDI CITY COMPLEX TAXI RANK
12.5	AND TURI		EID, R	GHT TO R66, PROCEED TO MAGUDU TOWN 69, TURN INTO CHURCH STREET IN VRYHEID, ) UTRECHT STREET AND PROCEED TO
12.6	PONGOLA	A TO DURBAN.		
	, MTUBAT ALONG R	UBA, EMPANGENI ON N2, LEAVING THE N2	2 AT N	NG N2, TO GOGELA, PROCEED TO HLUHLUWE MOUNT EDGECOMBE, JOIN AND PROCEED TO ARGYLE ROAD, TURN RIGHT AT THE FIRST TO DURBAN TAXI RANK AND RETURN.
12.7	ROAD, TU R34, PRO	IRN LEFT INTO R33 TO PAULPIETTERSBUF	RG, M	CEED AND TURN LEFT JOIN COMMONDALE PEVANE, BLOEDRIVER, TURN RIGHT INTO ADENI ROAD, PROCEED TO N11, TURN RIGHT
12.8	PONGOLA	A TO PIETERMARITZBURG		
	TO PAULF LEFT INTO ESTCOUF	PIETTERSBURG, VRYHEID, BLOODRIVER, Í D FIRST ROBOTS AND PROCEED, TURN RI	ound Ght Turn	CEED TO COMMONDALE, TURN LEFT INTO R33, EE, JOIN R68 AND PROCEED TO N11, TURN NTO R74, TURN LEFT INTO N3, PROCEED TO OFF TO GREYTOWN ROAD, TURN RIGHT TO PROCEED TO CHURCH STREET AND
12.9		A TO PEIT RETIEF.		
		NGOLA TAXI RANK, TURN RIGHT INTO N2, AXI RANK AND RETURN.	PRO	CEED TO PIET RETIEF, TURN LEFT INTO PIET



## transport

Department: Transport **Province of KwaZulu-Natal** 

## GAZETTE

LGKZNG63-2017-MAR

**REGION: ALL** 

-	FROM PONGOLA TAXI RANK, TURN RIGHT INTO N2, PROCEED TO PIET RETIEF, ERMELO, JOIN N17,PROCEED TO BETHAL, TRICHARDT, KINROSS, LEANDRA, DEVON, SPRINGS, BENONI, GERMISTON, PROCEED TO M1, TURN LEFT INTO RISSIK STREET, TURN RIGHT INTO DEVILARS STREET AND PROCEED INTO JOHANNESBURG PARK CITY TAXI RANK NO-2 AND RETURN
12.11	FROM AUTHORISED TAXI RANK IN IKHWEZI TO POINTS WITHIN THE PROVINCE OF KWAZULU-NATAL ONLY. NO PICKING UP OR SETTING DOWN OF PASSENGERS EN ROUTE.
12.12	NCONTSHANE TO PONGOLA. FROM NCOTSHANE TAXI RANK B TURN RIGHT TO P343, PROCEED TO ONVERWACHT ROAD, AND TURN RIGHT PROCEED TO NAUDE STREET: TURN RIGHT INTO PONGOLA TAXI RANK AND RETURN.

1)			transport Department: Transport Province of KwaZulu-Natal	2)	Gazette Number: LG	GAZETTE LGKZNG63-2017- MAR REGION: ALL
1	-	plication N	lumber: APP0086184 GAMA	2) 4)	Applicant Address:	KZNG03-2017-IWAR
	ID I	NO. 72021		,	P O BOX 446 PONGOLA 3170	
5)			nce Holder: NOT APPLICABLE PPLICABLE	6)	Existing Licence Hol NOT APPLICABLE	der Address:
7)	Ту	pe of appli	cation: NEW OPERATING LICENCE	8)	Operating Licence N	umber: NOTAVAILABLE
9)	Vel	hicle Type	: MINIBUS	10)	1 X 14 (SEATED) + 0	(STANDING)
11)		gion: ZULl				
12.1		NCONTSH	IANE TO PONGOLA.			
			OTSHANE TAXI RANK B TURN RIGHT TO P OCEED TO NAUDE STREET; TURN RIGHT			
12.2		FROM PO RETURN.	NGOLA TAXI RANK, TURN LEFT JOIN NAUE	DE ST	REET, TURN RIGHT T	O ONVERWACHT AND
12.3		PONGOLA	TO PONGOLA SUGAR MILL.			
		3. FROM F MILL AND	PONGOLA TAXI RANK, TURN LEFT JOIN N2 RETURN.	, PRO	CEED AND TURN RIG	HT TO PONGOLA SUGAR
12.4		FROM PONGOLA TAXI RANK, JOIN N2 TO GOLELA CROSSING, TURN LEFT PROCEED TO GOLELA BOARDER POST AND RETURN TO THE CROSSING, TURN LEFT JOIN N2, PROCEED TO INKONKONI CROSSING (JOZINI TURN OFF), TURN LEFT JOINING JOZINI ROAD AND PROCEED TO JOZINI TOWN, PROCEED TO KWASKIIEMELELE CROSS, TURN RIGHT INTO MANGUZI ROAD AND PROCEED INTO KWANGANASE TAXI RANK AND RETURN.				
12.5		PONGOLA	TO NONGOMA.			
		5. FROM PONGOLA TAXI RANK, TURN LEFT INTO N2 AND RIGHT INTO R66, PROCEED TO MAGUDU TOWN AND PROCEED TO NONGOMA TOWN AND PROCEED INTO ULUNDI CITY COMPLEX TAXI RANK AND RETURN.				
12.6		AND TURI TURN RIG	NGOLA TAXI RANK TURN LEFT INTO N2 AN N RIGHT TO R60 AND PROCEED TO VRYHE HT INTO CICIL EMME STREET, TURN LEFT TAXI RANK AND RETURN.	EID, R	69, TURN INTO CHUR	CH STREET IN VRYHEID,
12.7		PONGOLA	TO DURBAN.			
		FROM PONGOLA TAXI RANK, TURN RIGHT INTO AND ALONG N2, TO GOGELA, PROCEED TO HLUHLUWE , MTUBATUBA, EMPANGENI ON N2, LEAVING THE N2 AT MOUNT EDGECOMBE, JOIN AND PROCEED ALONG R67, TURN RIGHT AT THE FIRST INTERSECTION TO ARGYLE ROAD, TURN RIGHT AT THE FIRST ROBOTS, PROCEED TO UMGENI ROAD AND TURN RIGHT TO DURBAN TAXI RANK AND RETURN.				
12.8		ROAD, TU R34, PRO	NGOLA TAXI RANK, TURN RIGHT INTO N2, RN LEFT INTO R33 TO PAULPIETTERSBUR CEED AND TURN LEFT TO UTRECHT, JOIN /CASTLE TAXI RANK AND RETURN.	RG, MF	PEVANE, BLOEDRIVE	R, TURN RIGHT INTO
12.9		PONGOLA	TO PIETERMARITZBURG			
		FROM PONGOLA TAXI RANK, TURN RIGHT INTO N2, PROCEED TO COMMONDALE, TURN LEFT INTO R33 TO PAULPIETTERSBURG, VRYHEID, BLOODRIVER, DUNDEE, JOIN R68 AND PROCEED TO N11, TURN LEFT INTO FIRST ROBOTS AND PROCEED, TURN RIGHT INTO R74, TURN LEFT INTO N3, PROCEED TO ESTCOURT, MOOIRIVER, HOWICK, PROCEED AND TURN OFF TO GREYTOWN ROAD, TURN RIGHT TO THE FIRST ROBOTS INTO PIETERMARITZBURG CITY AND PROCEED TO CHURCH STREET AND RETURN.				

	<b>transport</b> Department:         Transport         Province of KwaZulu-Natal	GAZETTE LGKZNG63-2017- MAR REGION: ALL		
12.10	0 PONGOLA TO PEIT RETIEF.			
	FROM PONGOLA TAXI RANK, TURN RIGHT INTO N2, PROCEED TO PIET RETIEF RETIEF TAXI RANK AND RETURN.	, TURN LEFT INTO PIET		
12.11	FROM PONGOLA TAXI RANK, TURN RIGHT INTO N2, PROCEED TO PIET RETIEF, ERMELO, JOIN N17,PROCEED TO BETHAL, TRICHARDT, KINROSS, LEANDRA, DEVON, SPRINGS, BENONI, GERMISTON, PROCEED TO M1, TURN LEFT INTO RISSIK STREET, TURN RIGHT INTO DEVILARS STREET AND PROCEED INTO JOHANNESBURG PARK CITY TAXI RANK NO-2 AND RETURN			
12.12	FROM AUTHORISED TAXI RANK IN IKHWEZI TO POINTS WITHIN THE PROVINCE ONLY. NO PICKING UP OR SETTING DOWN OF PASSENGERS EN ROUTE.	E OF KWAZULU-NATAL		

			transport Department: Transport			GAZETTE LGKZNG63-2017- MAR	
	10100000		Province of KwaZulu-Natal			REGION: ALL	
3)	Ap ID I	<b>plicant:</b> ME NO. 48070 <sup>.</sup>	l <b>umber</b> : APP0086185 E NDLANGAMANDLA 15356086 IKHWEZI LOCAL AND LONG DISTANCE TA	2) 4)	Gazette Number: LGH Applicant Address: P O BOX 520 PONGOLA 3170	KZNG63-2017-MAR	
			n <b>ce Holder:</b> NOT APPLICABLE PPLICABLE	6)	Existing Licence Hole NOT APPLICABLE	der Address:	
7)	Тур	pe of appli	cation: NEW OPERATING LICENCE	8)	Operating Licence N	umber: NOTAVAILABLE	
1		hicle Type: gion: ZULL		10)	1 X 13 (SEATED) + 0	(STANDING)	
12.1		NCONTSH	ANE TO PONGOLA.				
			OTSHANE TAXI RANK B TURN RIGHT TO P OCEED TO NAUDE STREET; TURN RIGHT				
12.2		FROM POI RETURN.	NGOLA TAXI RANK, TURN LEFT JOIN NAUE	DE ST	REET, TURN RIGHT TO	O ONVERWACHT AND	
12.3		PONGOLA	TO PONGOLA SUGAR MILL.				
		3. FROM F MILL AND	ONGOLA TAXI RANK, TURN LEFT JOIN N2 RETURN.	, PRO	CEED AND TURN RIG	HT TO PONGOLA SUGAR	
12.4		FROM PONGOLA TAXI RANK, JOIN N2 TO GOLELA CROSSING, TURN LEFT PROCEED TO GOLELA BOARDER POST AND RETURN TO THE CROSSING, TURN LEFT JOIN N2, PROCEED TO INKONKONI CROSSING (JOZINI TURN OFF), TURN LEFT JOINING JOZINI ROAD AND PROCEED TO JOZINI TOWN, PROCEED TO KWASKIIEMELELE CROSS, TURN RIGHT INTO MANGUZI ROAD AND PROCEED INTO KWANGANASE TAXI RANK AND RETURN.				EED TO INKONKONI ED TO JOZINI TOWN,	
12.5		PONGOLA	TO NONGOMA.				
			ONGOLA TAXI RANK, TURN LEFT INTO N2 D PROCEED TO NONGOMA TOWN AND PR JRN.				
12.6		AND TURN	NGOLA TAXI RANK TURN LEFT INTO N2 AN N RIGHT TO R60 AND PROCEED TO VRYHE HT INTO CICIL EMME STREET, TURN LEFT TAXI RANK AND RETURN.	ID, R	69, TURN INTO CHUR	CH STREET IN VRYHEID,	
12.7		PONGOLA	TO DURBAN.				
	FROM PONGOLA TAXI RANK, TURN RIGHT INTO AND ALONG N2, TO GOGELA, PROCEED TO HLUHLUV , MTUBATUBA, EMPANGENI ON N2, LEAVING THE N2 AT MOUNT EDGECOMBE, JOIN AND PROCEED ALONG R67, TURN RIGHT AT THE FIRST INTERSECTION TO ARGYLE ROAD, TURN RIGHT AT THE FIRST ROBOTS, PROCEED TO UMGENI ROAD AND TURN RIGHT TO DURBAN TAXI RANK AND RETURN.			JOIN AND PROCEED RN RIGHT AT THE FIRST			
12.8		FROM PONGOLA TAXI RANK, TURN RIGHT INTO N2, PROCEED AND TURN LEFT JOIN COMMONDALE ROAD, TURN LEFT INTO R33 TO PAULPIETTERSBURG, MPEVANE, BLOEDRIVER, TURN RIGHT INTO R34, PROCEED AND TURN LEFT TO UTRECHT, JOIN MADADENI ROAD, PROCEED TO N11, TURN RIGHT INTO NEWCASTLE TAXI RANK AND RETURN.					
12.9	PONGOLA TO PIETERMARITZBURG						
		FROM PONGOLA TAXI RANK, TURN RIGHT INTO N2, PROCEED TO COMMONDALE, TURN LEFT INTO R33 TO PAULPIETTERSBURG, VRYHEID, BLOODRIVER, DUNDEE, JOIN R68 AND PROCEED TO N11, TURN LEFT INTO FIRST ROBOTS AND PROCEED, TURN RIGHT INTO R74, TURN LEFT INTO N3, PROCEED TO ESTCOURT, MOOIRIVER, HOWICK, PROCEED AND TURN OFF TO GREYTOWN ROAD, TURN RIGHT TO THE FIRST ROBOTS INTO PIETERMARITZBURG CITY AND PROCEED TO CHURCH STREET AND RETURN.					

	transport         Department:         Transport         Province of KwaZulu-Natal	GAZETTE LGKZNG63-2017- MAR REGION: ALL	
12.10	PONGOLA TO PEIT RETIEF.		
	FROM PONGOLA TAXI RANK, TURN RIGHT INTO N2, PROCEED TO PIET RETIE RETIEF TAXI RANK AND RETURN.	F, TURN LEFT INTO PIET	
12.11	FROM PONGOLA TAXI RANK, TURN RIGHT INTO N2, PROCEED TO PIET RETIEF, ERMELO, JOIN N17,PROCEED TO BETHAL, TRICHARDT, KINROSS, LEANDRA, DEVON, SPRINGS, BENONI, GERMISTON, PROCEED TO M1, TURN LEFT INTO RISSIK STREET, TURN RIGHT INTO DEVILARS STREET AND PROCEED INTO JOHANNESBURG PARK CITY TAXI RANK NO-2 AND RETURN		
12.12	FROM AUTHORISED TAXI RANK IN IKHWEZI TO POINTS WITHIN THE PROVINC ONLY. NO PICKING UP OR SETTING DOWN OF PASSENGERS EN ROUTE.	E OF KWAZULU-NATAL	

			<b>transport</b> Department: Transport Province of KwaZulu-Natal			GAZETTE LGKZNG63-2017- MAR REGION: ALL
1)	Applic	cation N	umber: APP0086187	2)	Gazette Number: LG	KZNG63-2017-MAR
	ID NO	. 61040	9 NDLANGAMANDLA 55868081 IKHWEZI LOCAL AND LONG DISTANCE TA	4)	Applicant Address: PO BOX 520 PONGOLA	
					3170	
			nce Holder: NOT APPLICABLE PPLICABLE	6)	Existing Licence Hol NOT APPLICABLE	der Address:
7)	Туре о	of appli	cation: NEW OPERATING LICENCE	8)	Operating Licence N	umber: NOTAVAILABLE
9)	Vehic	le Type:	MINIBUS	10)	1 X 15 (SEATED) + 0	(STANDING)
11)	Regio	n: ZULL	JLAND	-		
12.1			ANE TO PONGOLA.			
			OTSHANE TAXI RANK B TURN RIGHT TO P OCEED TO NAUDE STREET; TURN RIGHT			
12.2		om poi Turn.	NGOLA TAXI RANK, TURN LEFT JOIN NAUE	DE ST	REET, TURN RIGHT T	O ONVERWACHT AND
12.3	PO	NGOLA	TO PONGOLA SUGAR MILL.			
	MI	LL AND	PONGOLA TAXI RANK, TURN LEFT JOIN N2 RETURN.			
12.4	BC CR PR	FROM PONGOLA TAXI RANK, JOIN N2 TO GOLELA CROSSING, TURN LEFT PROCEED TO GOLELA BOARDER POST AND RETURN TO THE CROSSING, TURN LEFT JOIN N2, PROCEED TO INKONKONI CROSSING (JOZINI TURN OFF), TURN LEFT JOINING JOZINI ROAD AND PROCEED TO JOZINI TOWN, PROCEED TO KWASKIIEMELELE CROSS, TURN RIGHT INTO MANGUZI ROAD AND PROCEED INTO KWANGANASE TAXI RANK AND RETURN.				EED TO INKONKONI ED TO JOZINI TOWN,
12.5	PO	NGOLA	TO NONGOMA.			
	ТО	5. FROM PONGOLA TAXI RANK, TURN LEFT INTO N2 AND RIGHT INTO R66, PROCEED TO MAGUDU TOWN AND PROCEED TO NONGOMA TOWN AND PROCEED INTO ULUNDI CITY COMPLEX TAXI RANK AND RETURN.				
12.6	AN TU	FROM PONGOLA TAXI RANK TURN LEFT INTO N2 AND RIGHT TO R66, PROCEED TO MAGUDU TOWN AND TURN RIGHT TO R60 AND PROCEED TO VRYHEID, R69, TURN INTO CHURCH STREET IN VRYHE TURN RIGHT INTO CICIL EMME STREET, TURN LEFT INTO UTRECHT STREET AND PROCEED TO VRYHEID TAXI RANK AND RETURN.			CH STREET IN VRYHEID,	
12.7	PO	NGOLA	TO DURBAN.			
	, M AL	FROM PONGOLA TAXI RANK, TURN RIGHT INTO AND ALONG N2, TO GOGELA, PROCEED TO HLUHLUWE , MTUBATUBA, EMPANGENI ON N2, LEAVING THE N2 AT MOUNT EDGECOMBE, JOIN AND PROCEED ALONG R67, TURN RIGHT AT THE FIRST INTERSECTION TO ARGYLE ROAD, TURN RIGHT AT THE FIRST ROBOTS, PROCEED TO UMGENI ROAD AND TURN RIGHT TO DURBAN TAXI RANK AND RETURN.				
12.8	RC R3	FROM PONGOLA TAXI RANK, TURN RIGHT INTO N2, PROCEED AND TURN LEFT JOIN COMMONDALE ROAD, TURN LEFT INTO R33 TO PAULPIETTERSBURG, MPEVANE, BLOEDRIVER, TURN RIGHT INTO R34, PROCEED AND TURN LEFT TO UTRECHT, JOIN MADADENI ROAD, PROCEED TO N11, TURN RIGHT INTO NEWCASTLE TAXI RANK AND RETURN.				
12.9	PO	NGOLA	TO PIETERMARITZBURG			
	TO LE ES TH	FROM PONGOLA TAXI RANK, TURN RIGHT INTO N2, PROCEED TO COMMONDALE, TURN LEFT INTO R33 TO PAULPIETTERSBURG, VRYHEID, BLOODRIVER, DUNDEE, JOIN R68 AND PROCEED TO N11, TURN LEFT INTO FIRST ROBOTS AND PROCEED, TURN RIGHT INTO R74, TURN LEFT INTO N3, PROCEED TO ESTCOURT, MOOIRIVER, HOWICK, PROCEED AND TURN OFF TO GREYTOWN ROAD, TURN RIGHT TO THE FIRST ROBOTS INTO PIETERMARITZBURG CITY AND PROCEED TO CHURCH STREET AND RETURN.				

	transport         Department:         Transport         Province of KwaZulu-Natal	GAZETTE LGKZNG63-2017- MAR REGION: ALL	
12.10	PONGOLA TO PEIT RETIEF.		
	FROM PONGOLA TAXI RANK, TURN RIGHT INTO N2, PROCEED TO PIET RETIEF RETIEF TAXI RANK AND RETURN.	F, TURN LEFT INTO PIET	
12.11	FROM PONGOLA TAXI RANK, TURN RIGHT INTO N2, PROCEED TO PIET RETIEF, ERMELO, JOIN N17,PROCEED TO BETHAL, TRICHARDT, KINROSS, LEANDRA, DEVON, SPRINGS, BENONI, GERMISTON, PROCEED TO M1, TURN LEFT INTO RISSIK STREET, TURN RIGHT INTO DEVILARS STREET AND PROCEED INTO JOHANNESBURG PARK CITY TAXI RANK NO-2 AND RETURN		
12.12	FROM AUTHORISED TAXI RANK IN IKHWEZI TO POINTS WITHIN THE PROVINCI ONLY. NO PICKING UP OR SETTING DOWN OF PASSENGERS EN ROUTE.	E OF KWAZULU-NATAL	

			<b>transport</b> Department: Transport Province of KwaZulu-Natal			GAZETTE LGKZNG63-2017- MAR REGION: ALL
1)	Ap	plication N	lumber: APP0086188	2)	Gazette Number: LGI	KZNG63-2017-MAR
	ID İ	NO. 58050	JE SITHOLE 95480080 IKHWEZI LOCAL AND LONG DISTANCE TA	4)	Applicant Address: P O BOX 1770 PONGOLA	
					3170	
			nce Holder: NOT APPLICABLE APPLICABLE	6)	Existing Licence Hol NOT APPLICABLE	der Address:
7)	Тур	oe of appli	cation: NEW OPERATING LICENCE	8)	Operating Licence N	umber: NOTAVAILABLE
9)	Vel	hicle Type	: MINIBUS	10)	1 X 15 (SEATED) + 0	(STANDING)
11)	Reg	gion: ZULL	JLAND			
12.1			IANE TO PONGOLA.			
			OTSHANE TAXI RANK B TURN RIGHT TO P OCEED TO NAUDE STREET; TURN RIGHT I			
12.2		FROM PO RETURN.	NGOLA TAXI RANK, TURN LEFT JOIN NAUE	DE ST	REET, TURN RIGHT T	O ONVERWACHT AND
12.3		PONGOLA	A TO PONGOLA SUGAR MILL.			
		3. FROM PONGOLA TAXI RANK, TURN LEFT JOIN N2, PROCEED AND TURN RIGHT TO PONGOLA SUGA MILL AND RETURN.				
12.4		FROM PONGOLA TAXI RANK, JOIN N2 TO GOLELA CROSSING, TURN LEFT PROCEED TO GOLELA BOARDER POST AND RETURN TO THE CROSSING, TURN LEFT JOIN N2, PROCEED TO INKONKONI CROSSING (JOZINI TURN OFF), TURN LEFT JOINING JOZINI ROAD AND PROCEED TO JOZINI TOWN, PROCEED TO KWASKIIEMELELE CROSS, TURN RIGHT INTO MANGUZI ROAD AND PROCEED INTO KWANGANASE TAXI RANK AND RETURN.				EED TO INKONKONI ED TO JOZINI TOWN,
12.5		PONGOLA	A TO NONGOMA.			
	5. FROM PONGOLA TAXI RANK, TURN LEFT INTO N2 AND RIGHT INTO R66, PROCEED TO MAGUDU TOWN AND PROCEED TO NONGOMA TOWN AND PROCEED INTO ULUNDI CITY COMPLEX TAXI RA AND RETURN.					
12.6	FROM PONGOLA TAXI RANK TURN LEFT INTO N2 AND RIGHT TO R66, PROCEED TO MAGUDU TO AND TURN RIGHT TO R60 AND PROCEED TO VRYHEID, R69, TURN INTO CHURCH STREET IN VRY TURN RIGHT INTO CICIL EMME STREET, TURN LEFT INTO UTRECHT STREET AND PROCEED TO VRYHEID TAXI RANK AND RETURN.			CH STREET IN VRYHEID,		
12.7		PONGOLA	A TO DURBAN.			
		FROM PONGOLA TAXI RANK, TURN RIGHT INTO AND ALONG N2, TO GOGELA, PROCEED TO HLUHLUW, MTUBATUBA, EMPANGENI ON N2, LEAVING THE N2 AT MOUNT EDGECOMBE, JOIN AND PROCEED ALONG R67, TURN RIGHT AT THE FIRST INTERSECTION TO ARGYLE ROAD, TURN RIGHT AT THE FIRST ROBOTS, PROCEED TO UMGENI ROAD AND TURN RIGHT TO DURBAN TAXI RANK AND RETURN.				
12.8		FROM PONGOLA TAXI RANK, TURN RIGHT INTO N2, PROCEED AND TURN LEFT JOIN COMMONDALE ROAD, TURN LEFT INTO R33 TO PAULPIETTERSBURG, MPEVANE, BLOEDRIVER, TURN RIGHT INTO R34, PROCEED AND TURN LEFT TO UTRECHT, JOIN MADADENI ROAD, PROCEED TO N11, TURN RIGHT INTO NEWCASTLE TAXI RANK AND RETURN.				
12.9		PONGOLA	A TO PIETERMARITZBURG			
		FROM PONGOLA TAXI RANK, TURN RIGHT INTO N2, PROCEED TO COMMONDALE, TURN LEFT INTO R33 TO PAULPIETTERSBURG, VRYHEID, BLOODRIVER, DUNDEE, JOIN R68 AND PROCEED TO N11, TURN LEFT INTO FIRST ROBOTS AND PROCEED, TURN RIGHT INTO R74, TURN LEFT INTO N3, PROCEED TO ESTCOURT, MOOIRIVER, HOWICK, PROCEED AND TURN OFF TO GREYTOWN ROAD, TURN RIGHT TO THE FIRST ROBOTS INTO PIETERMARITZBURG CITY AND PROCEED TO CHURCH STREET AND RETURN.				

	i Taylar	<b>transport</b> Department: Transport <b>Province of KwaZulu-Nata</b> l		GAZETTE LGKZNG63-2017- MAR REGION: ALL
12.10	PONGOLA	TO PEIT RETIEF.		
		IGOLA TAXI RANK, TURN RIG XI RANK AND RETURN.	GHT INTO N2, PROCEED TO PIET RE	ETIEF, TURN LEFT INTO PIET
12.11	FROM PONGOLA TAXI RANK, TURN RIGHT INTO N2, PROCEED TO PIET RETIEF, ERMELO, JOIN N17,PROCEED TO BETHAL, TRICHARDT, KINROSS, LEANDRA, DEVON, SPRINGS, BENONI, GERMISTON, PROCEED TO M1, TURN LEFT INTO RISSIK STREET, TURN RIGHT INTO DEVILARS STREET AND PROCEED INTO JOHANNESBURG PARK CITY TAXI RANK NO-2 AND RETURN			
12.12			NEZI TO POINTS WITHIN THE PROV DWN OF PASSENGERS EN ROUTE.	/INCE OF KWAZULU-NATAL

1)	Application	transport   Department:   Transport   Province of KwaZulu-Natal   Number: APP0086189	2)	Gazette Number: LGł	GAZETTE LGKZNG63-2017- MAR REGION: ALL (ZNG63-2017-MAR	
	ID NO. 580	SE SIMELANE 4100578087 n: IKHWEZI LOCAL AND LONG DISTANCE TA	4)	<b>Applicant Address:</b> PO BOX 1307 PONGOLA		
5) Existing Licence Holder: NOT APPLICABLE ID NO. NOT APPLICABLE			6)	3170 <b>Existing Licence Hol</b> e NOT APPLICABLE	der Address:	
7)	Type of ap	plication: NEW OPERATING LICENCE	8)	Operating Licence N	umber: NOTAVAILABLE	
9)	Vehicle Ty	pe: MINIBUS	10)	1 X 15 (SEATED) + 0	(STANDING)	
, <u> </u>	Region: Zl	JLULAND				
12.1	NCONT	SHANE TO PONGOLA.				
		NCOTSHANE TAXI RANK B TURN RIGHT TO P PROCEED TO NAUDE STREET; TURN RIGHT				
12.2	FROM FROM F	PONGOLA TAXI RANK, TURN LEFT JOIN NAUI N.	DE ST	REET, TURN RIGHT TO	O ONVERWACHT AND	
12.3	3. FROM	DLA TO PONGOLA SUGAR MILL. M PONGOLA TAXI RANK, TURN LEFT JOIN N2 ND RETURN.	, PRO	CEED AND TURN RIGI	HT TO PONGOLA SUGAR	
12.4	FROM F BOARD CROSS PROCE	PONGOLA TAXI RANK, JOIN N2 TO GOLELA C ER POST AND RETURN TO THE CROSSING, ING (JOZINI TURN OFF), TURN LEFT JOINING ED TO KWASKIIEMELELE CROSS, TURN RIG GANASE TAXI RANK AND RETURN.	TURN ; JOZI	LEFT JOIN N2, PROCE NI ROAD AND PROCE	EED TO INKONKONI ED TO JOZINI TOWN,	
12.5	PONGC	DLA TO NONGOMA.				
		M PONGOLA TAXI RANK, TURN LEFT INTO N2 AND PROCEED TO NONGOMA TOWN AND PF ETURN.				
12.6	AND TU TURN F	PONGOLA TAXI RANK TURN LEFT INTO N2 AN IRN RIGHT TO R60 AND PROCEED TO VRYHE RIGHT INTO CICIL EMME STREET, TURN LEFT ID TAXI RANK AND RETURN.	EID, R	69, TURN INTO CHUR	CH STREET IN VRYHEID,	
12.7	PONGC	DLA TO DURBAN.				
	, MTUB. ALONG	FROM PONGOLA TAXI RANK, TURN RIGHT INTO AND ALONG N2, TO GOGELA, PROCEED TO HLUHLUW, MTUBATUBA, EMPANGENI ON N2, LEAVING THE N2 AT MOUNT EDGECOMBE, JOIN AND PROCEED ALONG R67, TURN RIGHT AT THE FIRST INTERSECTION TO ARGYLE ROAD, TURN RIGHT AT THE FIRST ROBOTS, PROCEED TO UMGENI ROAD AND TURN RIGHT TO DURBAN TAXI RANK AND RETURN.				
12.8	ROAD, R34, PF	FROM PONGOLA TAXI RANK, TURN RIGHT INTO N2, PROCEED AND TURN LEFT JOIN COMMONDALE ROAD, TURN LEFT INTO R33 TO PAULPIETTERSBURG, MPEVANE, BLOEDRIVER, TURN RIGHT INTO R34, PROCEED AND TURN LEFT TO UTRECHT, JOIN MADADENI ROAD, PROCEED TO N11, TURN RIGHT INTO NEWCASTLE TAXI RANK AND RETURN.				
12.9	PONGC	DLA TO PIETERMARITZBURG				
	FROM PONGOLA TAXI RANK, TURN RIGHT INTO N2, PROCEED TO COMMONDALE, TURN LEFT INTO R33 TO PAULPIETTERSBURG, VRYHEID, BLOODRIVER, DUNDEE, JOIN R68 AND PROCEED TO N11, TURN LEFT INTO FIRST ROBOTS AND PROCEED, TURN RIGHT INTO R74, TURN LEFT INTO N3, PROCEED TO ESTCOURT, MOOIRIVER, HOWICK, PROCEED AND TURN OFF TO GREYTOWN ROAD, TURN RIGHT TO THE FIRST ROBOTS INTO PIETERMARITZBURG CITY AND PROCEED TO CHURCH STREET AND RETURN.					

	transport         Department:         Transport         Province of KwaZulu-Natal	GAZETTE LGKZNG63-2017- MAR REGION: ALL	
12.10	PONGOLA TO PEIT RETIEF.		
	FROM PONGOLA TAXI RANK, TURN RIGHT INTO N2, PROCEED TO PIET RETIEF RETIEF TAXI RANK AND RETURN.	, TURN LEFT INTO PIET	
12.11	FROM PONGOLA TAXI RANK, TURN RIGHT INTO N2, PROCEED TO PIET RETIEF, ERMELO, JOIN N17,PROCEED TO BETHAL, TRICHARDT, KINROSS, LEANDRA, DEVON, SPRINGS, BENONI, GERMISTON, PROCEED TO M1, TURN LEFT INTO RISSIK STREET, TURN RIGHT INTO DEVILARS STREET AND PROCEED INTO JOHANNESBURG PARK CITY TAXI RANK NO-2 AND RETURN		
12.12	FROM AUTHORISED TAXI RANK IN IKHWEZI TO POINTS WITHIN THE PROVINCE ONLY. NO PICKING UP OR SETTING DOWN OF PASSENGERS EN ROUTE.	E OF KWAZULU-NATAL	

1)	Ap	plication N	transport Department: Transport Province of KwaZulu-Natal	2)	Gazette Number: LG	GAZETTE LGKZNG63-2017- MAR REGION: ALL (ZNG63-2017-MAR
3)	Ap ID	<b>plicant:</b> MI NO. 74112	H ZULU	4)	Applicant Address: P O BOX 1714 PONGOLA 3170	
			nce Holder: NOT APPLICABLE PPLICABLE	6)	Existing Licence Hol NOT APPLICABLE	der Address:
7)	Туј	pe of appli	cation: NEW OPERATING LICENCE	8)	Operating Licence N	umber: NOTAVAILABLE
9)	Ve	hicle Type	: MINIBUS	10)	1 X 15 (SEATED) + 0	(STANDING)
11)	Re	gion: ZULl	JLAND			
12.1		NCONTSH	IANE TO PONGOLA.			
			OTSHANE TAXI RANK B TURN RIGHT TO P OCEED TO NAUDE STREET; TURN RIGHT			
12.2		FROM PO RETURN.	NGOLA TAXI RANK, TURN LEFT JOIN NAUE	DE ST	REET, TURN RIGHT T	O ONVERWACHT AND
12.3		PONGOLA	TO PONGOLA SUGAR MILL.			
		MILL AND	-			
12.4		BOARDEF CROSSIN PROCEED	NGOLA TAXI RANK, JOIN N2 TO GOLELA C R POST AND RETURN TO THE CROSSING, G (JOZINI TURN OFF), TURN LEFT JOINING TO KWASKIIEMELELE CROSS, TURN RIGI NASE TAXI RANK AND RETURN.	furn Jozi	LEFT JOIN N2, PROC NI ROAD AND PROCE	EED TO INKONKONI ED TO JOZINI TOWN,
12.5		PONGOLA	TO NONGOMA.			
			PONGOLA TAXI RANK, TURN LEFT INTO N2 D PROCEED TO NONGOMA TOWN AND PR JRN.			
12.6		AND TURI TURN RIG	NGOLA TAXI RANK TURN LEFT INTO N2 AN N RIGHT TO R60 AND PROCEED TO VRYHE HT INTO CICIL EMME STREET, TURN LEFT TAXI RANK AND RETURN.	ID, R	69, TURN INTO CHUR	CH STREET IN VRYHEID,
12.7		PONGOLA	TO DURBAN.			
		FROM PONGOLA TAXI RANK, TURN RIGHT INTO AND ALONG N2, TO GOGELA, PROCEED TO HLUHLUW, MTUBATUBA, EMPANGENI ON N2, LEAVING THE N2 AT MOUNT EDGECOMBE, JOIN AND PROCEED ALONG R67, TURN RIGHT AT THE FIRST INTERSECTION TO ARGYLE ROAD, TURN RIGHT AT THE FIRST ROBOTS, PROCEED TO UMGENI ROAD AND TURN RIGHT TO DURBAN TAXI RANK AND RETURN.				JOIN AND PROCEED RN RIGHT AT THE FIRST
12.8	FROM PONGOLA TAXI RANK, TURN RIGHT INTO N2, PROCEED AND TURN LEFT JOIN COMMONDALE ROAD, TURN LEFT INTO R33 TO PAULPIETTERSBURG, MPEVANE, BLOEDRIVER, TURN RIGHT INTO R34, PROCEED AND TURN LEFT TO UTRECHT, JOIN MADADENI ROAD, PROCEED TO N11, TURN RIGHT INTO NEWCASTLE TAXI RANK AND RETURN.					R, TURN RIGHT INTO
12.9		PONGOLA	TO PIETERMARITZBURG			
		FROM PONGOLA TAXI RANK, TURN RIGHT INTO N2, PROCEED TO COMMONDALE, TURN LEFT INTO R33 TO PAULPIETTERSBURG, VRYHEID, BLOODRIVER, DUNDEE, JOIN R68 AND PROCEED TO N11, TURN LEFT INTO FIRST ROBOTS AND PROCEED, TURN RIGHT INTO R74, TURN LEFT INTO N3, PROCEED TO ESTCOURT, MOOIRIVER, HOWICK, PROCEED AND TURN OFF TO GREYTOWN ROAD, TURN RIGHT TO THE FIRST ROBOTS INTO PIETERMARITZBURG CITY AND PROCEED TO CHURCH STREET AND RETURN.				

	transport         Department:         Transport         Province of KwaZulu-Natal	GAZETTE LGKZNG63-2017- MAR REGION: ALL	
12.10	PONGOLA TO PEIT RETIEF.		
	FROM PONGOLA TAXI RANK, TURN RIGHT INTO N2, PROCEED TO PIET RET RETIEF TAXI RANK AND RETURN.	IEF, TURN LEFT INTO PIET	
12.11	FROM PONGOLA TAXI RANK, TURN RIGHT INTO N2, PROCEED TO PIET RETIEF, ERMELO, JOIN N17,PROCEED TO BETHAL, TRICHARDT, KINROSS, LEANDRA, DEVON, SPRINGS, BENONI, GERMISTON, PROCEED TO M1, TURN LEFT INTO RISSIK STREET, TURN RIGHT INTO DEVILARS STREET AND PROCEED INTO JOHANNESBURG PARK CITY TAXI RANK NO-2 AND RETURN		
12.12	FROM AUTHORISED TAXI RANK IN IKHWEZI TO POINTS WITHIN THE PROVINONLY. NO PICKING UP OR SETTING DOWN OF PASSENGERS EN ROUTE.	ICE OF KWAZULU-NATAL	

			transport Department: Transport Province of KwaZulu-Natal			GAZETTE LGKZNG63-2017- MAR REGION: ALL
1	•	•	lumber: APP0086191	2)	Gazette Number: LG	KZNG63-2017-MAR
	ĪD	plicant: MI NO. 74112 sociation:		4)	Applicant Address: P O BOX 1714 PONGOLA 3170	
5)			nce Holder: NOT APPLICABLE PPLICABLE	6)	Existing Licence Hol NOT APPLICABLE	der Address:
7)	Ту	pe of appli	cation: NEW OPERATING LICENCE	8)	Operating Licence N	umber: NOTAVAILABLE
9)	Ve	hicle Type	: MINIBUS	10)	1 X 15 (SEATED) + 0	(STANDING)
11)	Re	gion: ZULl	JLAND			
12.1	_	NCONTSH	IANE TO PONGOLA.			
			OTSHANE TAXI RANK B TURN RIGHT TO P OCEED TO NAUDE STREET; TURN RIGHT			
12.2		FROM PO RETURN.	NGOLA TAXI RANK, TURN LEFT JOIN NAUE	DE ST	REET, TURN RIGHT T	O ONVERWACHT AND
12.3		PONGOLA	TO PONGOLA SUGAR MILL.			
		3. FROM F MILL AND	PONGOLA TAXI RANK, TURN LEFT JOIN N2 RETURN.	, PRO	CEED AND TURN RIG	HT TO PONGOLA SUGAR
12.4		BOARDEF CROSSIN PROCEED	NGOLA TAXI RANK, JOIN N2 TO GOLELA C R POST AND RETURN TO THE CROSSING, G (JOZINI TURN OFF), TURN LEFT JOINING TO KWASKIIEMELELE CROSS, TURN RIGI NASE TAXI RANK AND RETURN.	JOZI	LEFT JOIN N2, PROC NI ROAD AND PROCE	EED TO INKONKONI ED TO JOZINI TOWN,
12.5		PONGOLA	A TO NONGOMA.			
			PONGOLA TAXI RANK, TURN LEFT INTO N2 D PROCEED TO NONGOMA TOWN AND PR JRN.			
12.6		AND TURI TURN RIG	NGOLA TAXI RANK TURN LEFT INTO N2 AN N RIGHT TO R60 AND PROCEED TO VRYHE SHT INTO CICIL EMME STREET, TURN LEFT TAXI RANK AND RETURN.	EID, R	69, TURN INTO CHUR	CH STREET IN VRYHEID,
12.7		PONGOLA	TO DURBAN.			
		, MTUBAT ALONG R	NGOLA TAXI RANK, TURN RIGHT INTO ANI UBA, EMPANGENI ON N2, LEAVING THE N2 37, TURN RIGHT AT THE FIRST INTERSECT PROCEED TO UMGENI ROAD AND TURN F	2 AT N 10N 1	IOUNT EDGECOMBE, TO ARGYLE ROAD, TU	JOIN AND PROCEED RN RIGHT AT THE FIRST
12.8	FROM PONGOLA TAXI RANK, TURN RIGHT INTO N2, PROCEED AND TURN LEFT JOIN COMMONDALE ROAD, TURN LEFT INTO R33 TO PAULPIETTERSBURG, MPEVANE, BLOEDRIVER, TURN RIGHT INTO R34, PROCEED AND TURN LEFT TO UTRECHT, JOIN MADADENI ROAD, PROCEED TO N11, TURN RIGHT INTO NEWCASTLE TAXI RANK AND RETURN.				R, TURN RIGHT INTO	
12.9		PONGOLA	TO PIETERMARITZBURG			
		TO PAULF LEFT INTO ESTCOUF	NGOLA TAXI RANK, TURN RIGHT INTO N2, PIETTERSBURG, VRYHEID, BLOODRIVER, E D FIRST ROBOTS AND PROCEED, TURN RI RT, MOOIRIVER, HOWICK, PROCEED AND T T ROBOTS INTO PIETERMARITZBURG CITY	ound Ght I Urn	EE, JOIN R68 AND PR NTO R74, TURN LEFT OFF TO GREYTOWN I	OCEED TO N11, TURN INTO N3, PROCEED TO ROAD, TURN RIGHT TO

	<b>transport</b> Department:         Transport         Province of KwaZulu-Natal	GAZETTE LGKZNG63-2017- MAR REGION: ALL	
12.10	PONGOLA TO PEIT RETIEF.		
	FROM PONGOLA TAXI RANK, TURN RIGHT INTO N2, PROCEED TO PIET RETIEF RETIEF TAXI RANK AND RETURN.	, TURN LEFT INTO PIET	
12.11	FROM PONGOLA TAXI RANK, TURN RIGHT INTO N2, PROCEED TO PIET RETIEF, ERMELO, JOIN N17,PROCEED TO BETHAL, TRICHARDT, KINROSS, LEANDRA, DEVON, SPRINGS, BENONI, GERMISTON, PROCEED TO M1, TURN LEFT INTO RISSIK STREET, TURN RIGHT INTO DEVILARS STREET AND PROCEED INTO JOHANNESBURG PARK CITY TAXI RANK NO-2 AND RETURN		
12.12	FROM AUTHORISED TAXI RANK IN IKHWEZI TO POINTS WITHIN THE PROVINCE ONLY. NO PICKING UP OR SETTING DOWN OF PASSENGERS EN ROUTE.	E OF KWAZULU-NATAL	

			transport Department: Transport Province of KwaZulu-Natal			GAZETTE LGKZNG63-2017- MAR REGION: ALL
1	-	-	lumber: APP0086194	2)	Gazette Number: LG	KZNG63-2017-MAR
3)	ID	plicant: BANO. 75092 Sociation:		4)	Applicant Address: PO BOX 667 PONGOLA 3170	
5)			nce Holder: NOT APPLICABLE PPLICABLE	6)	Existing Licence Hol NOT APPLICABLE	der Address:
7)	Ту	pe of appli	cation: NEW OPERATING LICENCE	8)	Operating Licence N	umber: NOTAVAILABLE
9)	Ve	hicle Type	: MINIBUS	10)	1 X 13 (SEATED) + 0	(STANDING)
11)	Re	gion: ZULl	JLAND			
12.1		NCONTSH	IANE TO PONGOLA.			
			OTSHANE TAXI RANK B TURN RIGHT TO P OCEED TO NAUDE STREET; TURN RIGHT			
12.2		FROM PO RETURN.	NGOLA TAXI RANK, TURN LEFT JOIN NAUE	DE ST	REET, TURN RIGHT T	O ONVERWACHT AND
12.3		PONGOLA	TO PONGOLA SUGAR MILL.			
		MILL AND				
12.4		BOARDEF CROSSIN PROCEED	NGOLA TAXI RANK, JOIN N2 TO GOLELA C R POST AND RETURN TO THE CROSSING, G (JOZINI TURN OFF), TURN LEFT JOINING TO KWASKIIEMELELE CROSS, TURN RIGI NASE TAXI RANK AND RETURN.	JOZI	LEFT JOIN N2, PROC NI ROAD AND PROCE	EED TO INKONKONI ED TO JOZINI TOWN,
12.5		PONGOLA	TO NONGOMA.			
			PONGOLA TAXI RANK, TURN LEFT INTO N2 D PROCEED TO NONGOMA TOWN AND PR JRN.			
12.6		AND TURI TURN RIG	NGOLA TAXI RANK TURN LEFT INTO N2 AN N RIGHT TO R60 AND PROCEED TO VRYHE HT INTO CICIL EMME STREET, TURN LEFT TAXI RANK AND RETURN.	EID, R	69, TURN INTO CHUR	CH STREET IN VRYHEID,
12.7		PONGOLA	TO DURBAN.			
		FROM PONGOLA TAXI RANK, TURN RIGHT INTO AND ALONG N2, TO GOGELA, PROCEED TO HLUHLUW , MTUBATUBA, EMPANGENI ON N2, LEAVING THE N2 AT MOUNT EDGECOMBE, JOIN AND PROCEED ALONG R67, TURN RIGHT AT THE FIRST INTERSECTION TO ARGYLE ROAD, TURN RIGHT AT THE FIRST ROBOTS, PROCEED TO UMGENI ROAD AND TURN RIGHT TO DURBAN TAXI RANK AND RETURN.				JOIN AND PROCEED RN RIGHT AT THE FIRST
12.8	B FROM PONGOLA TAXI RANK, TURN RIGHT INTO N2, PROCEED AND TURN LEFT JOIN COMMONDALE ROAD, TURN LEFT INTO R33 TO PAULPIETTERSBURG, MPEVANE, BLOEDRIVER, TURN RIGHT INTO R34, PROCEED AND TURN LEFT TO UTRECHT, JOIN MADADENI ROAD, PROCEED TO N11, TURN RIGHT INTO NEWCASTLE TAXI RANK AND RETURN.				R, TURN RIGHT INTO	
12.9		PONGOLA	TO PIETERMARITZBURG			
		FROM PONGOLA TAXI RANK, TURN RIGHT INTO N2, PROCEED TO COMMONDALE, TURN LEFT INTO R33, TO PAULPIETTERSBURG, VRYHEID, BLOODRIVER, DUNDEE, JOIN R68 AND PROCEED TO N11, TURN LEFT INTO FIRST ROBOTS AND PROCEED, TURN RIGHT INTO R74, TURN LEFT INTO N3, PROCEED TO ESTCOURT, MOOIRIVER, HOWICK, PROCEED AND TURN OFF TO GREYTOWN ROAD, TURN RIGHT TO THE FIRST ROBOTS INTO PIETERMARITZBURG CITY AND PROCEED TO CHURCH STREET AND RETURN.				

	<b>transport</b> Department:         Transport         Province of KwaZulu-Natal	GAZETTE LGKZNG63-2017- MAR REGION: ALL	
12.10	PONGOLA TO PEIT RETIEF.		
	FROM PONGOLA TAXI RANK, TURN RIGHT INTO N2, PROCEED TO PIET RETIEN RETIEF TAXI RANK AND RETURN.	F, TURN LEFT INTO PIET	
12.11	FROM PONGOLA TAXI RANK, TURN RIGHT INTO N2, PROCEED TO PIET RETIEF, ERMELO, JOIN N17,PROCEED TO BETHAL, TRICHARDT, KINROSS, LEANDRA, DEVON, SPRINGS, BENONI, GERMISTON, PROCEED TO M1, TURN LEFT INTO RISSIK STREET, TURN RIGHT INTO DEVILARS STREET AND PROCEED INTO JOHANNESBURG PARK CITY TAXI RANK NO-2 AND RETURN		
12.12	FROM AUTHORISED TAXI RANK IN IKHWEZI TO POINTS WITHIN THE PROVINC ONLY. NO PICKING UP OR SETTING DOWN OF PASSENGERS EN ROUTE.	E OF KWAZULU-NATAL	

			transport Department: Transport Province of KwaZulu-Natal			GAZETTE LGKZNG63-2017- MAR REGION: ALL
			lumber: APP0086195	2)	Gazette Number: LGI	KZNG63-2017-MAR
3)	ID I	<b>NO</b> . 60012	S MNGUNI 75651083 IKHWEZI LOCAL AND LONG DISTANCE TA	4)	Applicant Address: P O BOX 1234 PONGOLA 3170	
			nce Holder: NOT APPLICABLE PPLICABLE	6)	Existing Licence Hol NOT APPLICABLE	der Address:
7)	Туј	pe of appli	cation: NEW OPERATING LICENCE	8)	Operating Licence N	umber: NOTAVAILABLE
9)	Ve	hicle Type	: MINIBUS	10)	1 X 15 (SEATED) + 0	(STANDING)
11)	Re	gion: ZULl	JLAND			
12.1		NCONTSH	IANE TO PONGOLA.			
			OTSHANE TAXI RANK B TURN RIGHT TO P OCEED TO NAUDE STREET; TURN RIGHT			
12.2		FROM PO RETURN.	NGOLA TAXI RANK, TURN LEFT JOIN NAUE	DE ST	REET, TURN RIGHT TO	O ONVERWACHT AND
12.3		PONGOLA	TO PONGOLA SUGAR MILL.			
		3. FROM F MILL AND	PONGOLA TAXI RANK, TURN LEFT JOIN N2 RETURN.	, PRO	CEED AND TURN RIG	HT TO PONGOLA SUGAR
12.4		BOARDEF CROSSIN PROCEED	NGOLA TAXI RANK, JOIN N2 TO GOLELA C R POST AND RETURN TO THE CROSSING, G (JOZINI TURN OFF), TURN LEFT JOINING TO KWASKIIEMELELE CROSS, TURN RIGI NASE TAXI RANK AND RETURN.	JOZI	LEFT JOIN N2, PROC NI ROAD AND PROCE	EED TO INKONKONI ED TO JOZINI TOWN,
12.5		PONGOLA	TO NONGOMA.			
			PONGOLA TAXI RANK, TURN LEFT INTO N2 D PROCEED TO NONGOMA TOWN AND PR JRN.			
12.6		AND TURI TURN RIG	NGOLA TAXI RANK TURN LEFT INTO N2 AN N RIGHT TO R60 AND PROCEED TO VRYHE SHT INTO CICIL EMME STREET, TURN LEFT TAXI RANK AND RETURN.	EID, R	69, TURN INTO CHUR	CH STREET IN VRYHEID,
12.7		PONGOLA	TO DURBAN.			
		, MTUBAT ALONG R	NGOLA TAXI RANK, TURN RIGHT INTO AND UBA, EMPANGENI ON N2, LEAVING THE N2 67, TURN RIGHT AT THE FIRST INTERSECT PROCEED TO UMGENI ROAD AND TURN F	2 AT N TION T	IOUNT EDGECOMBÉ, O ARGYLE ROAD, TU	JOIN AND PROCEED RN RIGHT AT THE FIRST
12.8	FROM PONGOLA TAXI RANK, TURN RIGHT INTO N2, PROCEED AND TURN LEFT JOIN COMMONDALE ROAD, TURN LEFT INTO R33 TO PAULPIETTERSBURG, MPEVANE, BLOEDRIVER, TURN RIGHT INTO R34, PROCEED AND TURN LEFT TO UTRECHT, JOIN MADADENI ROAD, PROCEED TO N11, TURN RIGH INTO NEWCASTLE TAXI RANK AND RETURN.				R, TURN RIGHT INTO	
12.9		PONGOLA	TO PIETERMARITZBURG			
		TO PAULF LEFT INTO ESTCOUF	NGOLA TAXI RANK, TURN RIGHT INTO N2, PIETTERSBURG, VRYHEID, BLOODRIVER, E D FIRST ROBOTS AND PROCEED, TURN RI RT, MOOIRIVER, HOWICK, PROCEED AND T T ROBOTS INTO PIETERMARITZBURG CITY	ound Ght I Urn	EE, JOIN R68 AND PR( NTO R74, TURN LEFT OFF TO GREYTOWN F	OCEED TO N11, TURN INTO N3, PROCEED TO ROAD, TURN RIGHT TO

	transport         Department:         Transport         Province of KwaZulu-Natal	GAZETTE LGKZNG63-2017- MAR REGION: ALL	
12.10	PONGOLA TO PEIT RETIEF.		
	FROM PONGOLA TAXI RANK, TURN RIGHT INTO N2, PROCEED TO PIET RETIEF RETIEF TAXI RANK AND RETURN.	, TURN LEFT INTO PIET	
12.11	FROM PONGOLA TAXI RANK, TURN RIGHT INTO N2, PROCEED TO PIET RETIEF, ERMELO, JOIN N17,PROCEED TO BETHAL, TRICHARDT, KINROSS, LEANDRA, DEVON, SPRINGS, BENONI, GERMISTON, PROCEED TO M1, TURN LEFT INTO RISSIK STREET, TURN RIGHT INTO DEVILARS STREET AND PROCEED INTO JOHANNESBURG PARK CITY TAXI RANK NO-2 AND RETURN		
12.12	FROM AUTHORISED TAXI RANK IN IKHWEZI TO POINTS WITHIN THE PROVINCE ONLY. NO PICKING UP OR SETTING DOWN OF PASSENGERS EN ROUTE.	E OF KWAZULU-NATAL	

1)	Apj	plication N	transport Department: Transport Province of KwaZulu-Natal	2)	Gazette Number: LG	GAZETTE LGKZNG63-2017- MAR REGION: ALL KZNG63-2017-MAR
	ID I	<b>NO.</b> 72010	ENYATHIKAZI 35824082 IKHWEZI LOCAL AND LONG DISTANCE TA	4)	Applicant Address: PO BOX 1949 PONGOLA	
	5) Existing Licence Holder: NOT APPLICABLE ID NO. NOT APPLICABLE			6)	3170 <b>Existing Licence Hol</b> NOT APPLICABLE	der Address:
7)	Тур	oe of appli	cation: NEW OPERATING LICENCE	8)	Operating Licence N	umber: NOTAVAILABLE
9)	Veł	nicle Type	: MINIBUS	10)	1 X 14 (SEATED) + 0	(STANDING)
11)	Reg	gion: ZULL	JLAND			
12.1		NCONTSH	IANE TO PONGOLA.			
			OTSHANE TAXI RANK B TURN RIGHT TO P OCEED TO NAUDE STREET; TURN RIGHT			
12.2		FROM PO RETURN.	NGOLA TAXI RANK, TURN LEFT JOIN NAUE	DE ST	REET, TURN RIGHT T	O ONVERWACHT AND
12.3		PONGOLA	TO PONGOLA SUGAR MILL.			
		MILL AND	-			
12.4		BOARDER CROSSINO PROCEED	NGOLA TAXI RANK, JOIN N2 TO GOLELA C R POST AND RETURN TO THE CROSSING, G (JOZINI TURN OFF), TURN LEFT JOINING TO KWASKIIEMELELE CROSS, TURN RIGI NASE TAXI RANK AND RETURN.	TURN JOZI	LEFT JOIN N2, PROC NI ROAD AND PROCE	EED TO INKONKONI ED TO JOZINI TOWN,
12.5		PONGOLA	TO NONGOMA.			
	· · · ·		PONGOLA TAXI RANK, TURN LEFT INTO N2 D PROCEED TO NONGOMA TOWN AND PR JRN.			
12.6		AND TURI TURN RIG	NGOLA TAXI RANK TURN LEFT INTO N2 AN N RIGHT TO R60 AND PROCEED TO VRYHE 3HT INTO CICIL EMME STREET, TURN LEFT TAXI RANK AND RETURN.	ID, R	69, TURN INTO CHUR	CH STREET IN VRYHEID,
12.7		PONGOLA	TO DURBAN.			
		FROM PONGOLA TAXI RANK, TURN RIGHT INTO AND ALONG N2, TO GOGELA, PROCEED TO HLUHLUWE , MTUBATUBA, EMPANGENI ON N2, LEAVING THE N2 AT MOUNT EDGECOMBE, JOIN AND PROCEED ALONG R67, TURN RIGHT AT THE FIRST INTERSECTION TO ARGYLE ROAD, TURN RIGHT AT THE FIRST ROBOTS, PROCEED TO UMGENI ROAD AND TURN RIGHT TO DURBAN TAXI RANK AND RETURN.				
12.8		FROM PONGOLA TAXI RANK, TURN RIGHT INTO N2, PROCEED AND TURN LEFT JOIN COMMONDALE ROAD, TURN LEFT INTO R33 TO PAULPIETTERSBURG, MPEVANE, BLOEDRIVER, TURN RIGHT INTO R34, PROCEED AND TURN LEFT TO UTRECHT, JOIN MADADENI ROAD, PROCEED TO N11, TURN RIGHT INTO NEWCASTLE TAXI RANK AND RETURN.				
12.9		PONGOLA	TO PIETERMARITZBURG			
		FONGOLA TO PIETERMARTIZEURG FROM PONGOLA TAXI RANK, TURN RIGHT INTO N2, PROCEED TO COMMONDALE, TURN LEFT INTO R33, TO PAULPIETTERSBURG, VRYHEID, BLOODRIVER, DUNDEE, JOIN R68 AND PROCEED TO N11, TURN LEFT INTO FIRST ROBOTS AND PROCEED, TURN RIGHT INTO R74, TURN LEFT INTO N3, PROCEED TO ESTCOURT, MOOIRIVER, HOWICK, PROCEED AND TURN OFF TO GREYTOWN ROAD, TURN RIGHT TO THE FIRST ROBOTS INTO PIETERMARITZBURG CITY AND PROCEED TO CHURCH STREET AND RETURN.				

	transport         Department:         Transport         Province of KwaZulu-Natal	GAZETTE LGKZNG63-2017- MAR REGION: ALL
12.10	PONGOLA TO PEIT RETIEF.	
	FROM PONGOLA TAXI RANK, TURN RIGHT INTO N2, PROCEED TO PIET RETIEF RETIEF TAXI RANK AND RETURN.	, TURN LEFT INTO PIET
12.11	FROM PONGOLA TAXI RANK, TURN RIGHT INTO N2, PROCEED TO PIET RETIEF N17,PROCEED TO BETHAL, TRICHARDT, KINROSS, LEANDRA, DEVON, SPRING PROCEED TO M1, TURN LEFT INTO RISSIK STREET , TURN RIGHT INTO DEVILA PROCEED INTO JOHANNESBURG PARK CITY TAXI RANK NO-2 AND RETURN	S, BENONI, GERMISTON,
12.12	FROM AUTHORISED TAXI RANK IN IKHWEZI TO POINTS WITHIN THE PROVINCE ONLY. NO PICKING UP OR SETTING DOWN OF PASSENGERS EN ROUTE.	E OF KWAZULU-NATAL

			transport Department: Transport Province of KwaZulu-Natal	2		GAZETTE LGKZNG63-2017- MAR REGION: ALL
1	-	plication N plicant: TS	lumber: APP0086197	2) 4)	Gazette Number: LG Applicant Address:	KZNG63-2017-MAR
	ID I	<b>NO</b> . 50101		4)	P O BOX 1800 PONGOLA 3170	
			nce Holder: NOT APPLICABLE PPLICABLE	6)	Existing Licence Hol NOT APPLICABLE	der Address:
7)	Ту	pe of appli	cation: NEW OPERATING LICENCE	8)	Operating Licence N	umber: NOTAVAILABLE
9)	Vel	hicle Type	: MINIBUS	10)	1 X 15 (SEATED) + 0	(STANDING)
11)	Re	gion: ZULl	JLAND			
12.1		NCONTSH	IANE TO PONGOLA.			
			OTSHANE TAXI RANK B TURN RIGHT TO P OCEED TO NAUDE STREET; TURN RIGHT			
12.2		FROM PO RETURN.	NGOLA TAXI RANK, TURN LEFT JOIN NAUE	DE ST	REET, TURN RIGHT T	O ONVERWACHT AND
12.3		PONGOLA	TO PONGOLA SUGAR MILL.			
		MILL AND				
12.4		BOARDEF CROSSING PROCEED	NGOLA TAXI RANK, JOIN N2 TO GOLELA C R POST AND RETURN TO THE CROSSING, G (JOZINI TURN OFF), TURN LEFT JOINING TO KWASKIIEMELELE CROSS, TURN RIGI NASE TAXI RANK AND RETURN.	JOZI	LEFT JOIN N2, PROC NI ROAD AND PROCE	EED TO INKONKONI ED TO JOZINI TOWN,
12.5		PONGOLA	TO NONGOMA.			
			PONGOLA TAXI RANK, TURN LEFT INTO N2 D PROCEED TO NONGOMA TOWN AND PR JRN.			
12.6		AND TURI TURN RIG	NGOLA TAXI RANK TURN LEFT INTO N2 AN N RIGHT TO R60 AND PROCEED TO VRYHE SHT INTO CICIL EMME STREET, TURN LEFT TAXI RANK AND RETURN.	EID, R	69, TURN INTO CHUR	CH STREET IN VRYHEID,
12.7		PONGOLA	TO DURBAN.			
		, MTUBAT ALONG R	NGOLA TAXI RANK, TURN RIGHT INTO AND UBA, EMPANGENI ON N2, LEAVING THE N2 37, TURN RIGHT AT THE FIRST INTERSECT PROCEED TO UMGENI ROAD AND TURN R	2 AT N TON T	IOUNT EDGECOMBÉ, O ARGYLE ROAD, TU	JOIN AND PROCEED RN RIGHT AT THE FIRST
12.8		ROAD, TU R34, PRO	NGOLA TAXI RANK, TURN RIGHT INTO N2, RN LEFT INTO R33 TO PAULPIETTERSBUR CEED AND TURN LEFT TO UTRECHT, JOIN /CASTLE TAXI RANK AND RETURN.	RG, MF	PEVANE, BLOEDRIVE	R, TURN RIGHT INTO
12.9		PONGOLA	A TO PIETERMARITZBURG			
		TO PAULF LEFT INTO ESTCOUR	NGOLA TAXI RANK, TURN RIGHT INTO N2, PIETTERSBURG, VRYHEID, BLOODRIVER, E D FIRST ROBOTS AND PROCEED, TURN RI T, MOOIRIVER, HOWICK, PROCEED AND T T ROBOTS INTO PIETERMARITZBURG CITY	ound Ght I Urn	EE, JOIN R68 AND PR NTO R74, TURN LEFT OFF TO GREYTOWN F	OCEED TO N11, TURN INTO N3, PROCEED TO ROAD, TURN RIGHT TO

	<b>transport</b> Department:         Transport         Province of KwaZulu-Natal	GAZETTE LGKZNG63-2017- MAR REGION: ALL
12.10	PONGOLA TO PEIT RETIEF.	
	FROM PONGOLA TAXI RANK, TURN RIGHT INTO N2, PROCEED TO PIET RETIEF RETIEF TAXI RANK AND RETURN.	, TURN LEFT INTO PIET
12.11	FROM PONGOLA TAXI RANK, TURN RIGHT INTO N2, PROCEED TO PIET RETIEF N17,PROCEED TO BETHAL, TRICHARDT, KINROSS, LEANDRA, DEVON, SPRING PROCEED TO M1, TURN LEFT INTO RISSIK STREET, TURN RIGHT INTO DEVILA PROCEED INTO JOHANNESBURG PARK CITY TAXI RANK NO-2 AND RETURN	S, BENONI, GERMISTON,
12.12	FROM AUTHORISED TAXI RANK IN IKHWEZI TO POINTS WITHIN THE PROVINCE ONLY. NO PICKING UP OR SETTING DOWN OF PASSENGERS EN ROUTE.	E OF KWAZULU-NATAL

			transport Department: Transport Province of KwaZulu-Natal	0)		GAZETTE LGKZNG63-2017- MAR REGION: ALL
1	-	•	lumber: APP0086198	2) 1)	Gazette Number: LG	KZNG63-2017-MAR
·	ID I	<b>NO</b> . 61122	KHUMALO 55471085 IKHWEZI LOCAL AND LONG DISTANCE TA	4)	Applicant Address: PO BOX 1840 PONGOLA	
					3170	
			nce Holder: NOT APPLICABLE PPLICABLE	6)	Existing Licence Hol NOT APPLICABLE	der Address:
7)	Ту	pe of appli	cation: NEW OPERATING LICENCE	8)	Operating Licence N	umber: NOTAVAILABLE
9)	Vel	hicle Type	MINIBUS	10)	1 X 15 (SEATED) + 0	(STANDING)
11)	Re	gion: ZULl	JLAND			
12.1		NCONTSH	IANE TO PONGOLA.			
		RIGHT PR	OTSHANE TAXI RANK B TURN RIGHT TO P OCEED TO NAUDE STREET; TURN RIGHT	INTO	PONGOLA TAXI RANK	AND RETURN.
12.2		FROM PO RETURN.	NGOLA TAXI RANK, TURN LEFT JOIN NAUE	DE ST	REET, TURN RIGHT T	O ONVERWACHT AND
12.3		PONGOLA	TO PONGOLA SUGAR MILL.			
		MILL AND	-			
12.4		BOARDER CROSSING PROCEED	NGOLA TAXI RANK, JOIN N2 TO GOLELA C R POST AND RETURN TO THE CROSSING, G (JOZINI TURN OFF), TURN LEFT JOINING TO KWASKIIEMELELE CROSS, TURN RIGI NASE TAXI RANK AND RETURN.	TURN JOZI	LEFT JOIN N2, PROC NI ROAD AND PROCE	EED TO INKONKONI ED TO JOZINI TOWN,
12.5		PONGOLA	TO NONGOMA.			
			PONGOLA TAXI RANK, TURN LEFT INTO N2 D PROCEED TO NONGOMA TOWN AND PR JRN.			
12.6		AND TURN	NGOLA TAXI RANK TURN LEFT INTO N2 AN N RIGHT TO R60 AND PROCEED TO VRYHE HT INTO CICIL EMME STREET, TURN LEFT TAXI RANK AND RETURN.	ID, R	69, TURN INTO CHUR	CH STREET IN VRYHEID,
12.7		PONGOLA	TO DURBAN.			
		, MTUBAT ALONG R	NGOLA TAXI RANK, TURN RIGHT INTO ANI UBA, EMPANGENI ON N2, LEAVING THE N2 57, TURN RIGHT AT THE FIRST INTERSECT PROCEED TO UMGENI ROAD AND TURN R	2 AT N	OUNT EDGECOMBE, O ARGYLE ROAD, TU	JOIN AND PROCEED RN RIGHT AT THE FIRST
12.8		ROAD, TU R34, PRO	NGOLA TAXI RANK, TURN RIGHT INTO N2, RN LEFT INTO R33 TO PAULPIETTERSBUR CEED AND TURN LEFT TO UTRECHT, JOIN /CASTLE TAXI RANK AND RETURN.	G, MF	PEVANE, BLOEDRIVE	R, TURN RIGHT INTO
12.9		PONGOLA	TO PIETERMARITZBURG			
		TO PAULF LEFT INTO ESTCOUR	NGOLA TAXI RANK, TURN RIGHT INTO N2, PIETTERSBURG, VRYHEID, BLOODRIVER, E D FIRST ROBOTS AND PROCEED, TURN RI T, MOOIRIVER, HOWICK, PROCEED AND T T ROBOTS INTO PIETERMARITZBURG CITY	oundi Ght I Urn	EE, JOIN R68 AND PR NTO R74, TURN LEFT OFF TO GREYTOWN F	OCEED TO N11, TURN INTO N3, PROCEED TO ROAD, TURN RIGHT TO

	i Taylar	transport Department: Transport Province of KwaZulu-Natal		GAZETTE LGKZNG63-2017- MAR REGION: ALL
12.10	PONGOLA	TO PEIT RETIEF.		
		IGOLA TAXI RANK, TURN RIG XI RANK AND RETURN.	GHT INTO N2, PROCEED TO PIET RE	ETIEF, TURN LEFT INTO PIET
12.11	N17,PROCE	EED TO BETHAL, TRICHARD TO M1, TURN LEFT INTO RIS	SHT INTO N2, PROCEED TO PIET RE T, KINROSS, LEANDRA, DEVON, SPI SIK STREET , TURN RIGHT INTO DE & CITY TAXI RANK NO-2 AND RETUF	RINGS, BENONI, GERMISTON, EVILARS STREET AND
12.12			NEZI TO POINTS WITHIN THE PROV DWN OF PASSENGERS EN ROUTE.	/INCE OF KWAZULU-NATAL

			<b>transport</b> Department: Transport Province of KwaZulu-Natal			GAZETTE LGKZNG63-2017- MAR REGION: ALL
1)	An	plication N	Jumber: APP0086201	2)	Gazette Number: LG	
3)	Ap ID	oplicant: M NO. 67070	S ZWANE	4)	Applicant Address: P.O. BOX 20021 EZAKHENI KWAZULU-NATAL 3381	
5)			nce Holder: NOT APPLICABLE APPLICABLE	6)	Existing Licence Ho NOT APPLICABLE	der Address:
7)	Ту	pe of appli	cation: NEW OPERATING LICENCE	8)	Operating Licence N	umber: NOTAVAILABLE
9)	Ve	hicle Type	: MINIBUS	10)	1 X 13 (SEATED) + 0	(STANDING)
11)	Re	gion: UTH	UKELA			
12.1		ROSBOOI	M TO LADYSMITH / LYLEE STREET TAXI RA	NK.		
		INBOUND				
		AND TURI	ROSBOOM TAXI RANK D367 INTO SKIETDR N LEFT INTO R103 OFFLOAD AND LOAD OF POORT, TURN INTO R103 AND TURN RIGHT	R ALO	NG SKIETDRIFT OFFL	OAD AND LOAD, TURN
		INBOUND				
			INSIMBINI TAXI RANK IN ROSBOOM GOODI D TURN RIGHT INTO N11 INTO LYELL STRE			O R103 OFFLOAD AND
		OUTBOUN	ND.			
		STREET I TURN INT RIGHT IN	LYELL STREET TAXI RANK TURN LEFT INT NTO N11 AND TURN LEFT INTO R103 ROAD O KIPOORT, OFFLOAD AND LOAD ALONG TO ROSBOOM TAXI RANK. ALTERNATIVEL AND LOAD THEN PROCEED INTO INSIMBI	) AND KLIPC Y, FR	TURN RIGHT INTO S OORT AND TURN INTO OM R103 ROAD TURN	KIETDRIFT ROAD AND 0 D367 ROAD AND TURN 1 RIGHT INTO D367

	<b>transport</b> Department:         Transport         Province of KwaZulu-Natal		GAZETTE LGKZNG63-2017- MAR REGION: ALL
1)	Application Number: APP0086203	2)	Gazette Number: LGKZNG63-2017-MAR
3)	Applicant: OP SITHOLE ID NO. 6001016316087 Association: NOT AVAILABLE	4)	Applicant Address: P O BOX 1199 MTUBATUBA 3935
5)	Existing Licence Holder: NOT APPLICABLE ID NO. NOT APPLICABLE	6)	Existing Licence Holder Address: NOT APPLICABLE
7)	Type of application: NEW OPERATING LICENCE	8)	Operating Licence Number: NOTAVAILABLE
9)	Vehicle Type: METERED TAXI	10)	1 X 0-8 (SEATED) + 0 (STANDING)
11)	Region: UMKHANYAKUDE		
12.1	FROM UITSPAN COMPLEX IN ST LUCIA CBD TO A AFTER, AND RETURN TO THE POINT OF DEPART		ITS WITHIN FIFTY KILOMETRE RADIUS THERE

			<b>transport</b> Department: Transport <b>Province of KwaZulu-Natal</b>			GAZETTE LGKZNG63-2017- MAR REGION: ALL
1)	Appl	ication N	lumber: APP0086204	2)	Gazette Number: LGk	
3)	Appl ID NO	licant: BV 0. 650704	V DUBAZANE 45828082 KLIPRIVER TAXI ASSOCIATION	4)	Applicant Address: P.O BOX 2872 LADYSMITH KWAZULU-NATAL 3370	
5)			nce Holder: NOT APPLICABLE PPLICABLE	6)	Existing Licence Hold NOT APPLICABLE	der Address:
7)	Туре	e of appli	cation: NEW OPERATING LICENCE	8)	Operating Licence Nu	Imber: NOTAVAILABLE
9)	Vehi	cle Type:	MINIBUS	10)	1 X 13 (SEATED) + 0 (	STANDING)
11)	Regi	on: UTH	JKELA			
12.1			EADVILLE TAXI RANK, JOIN MADIBA ROAD ROAD, AND PROCEED TO PIETERS INDUS			
12.2	S	TEADVIL	LE TO LADYSMITH / LYELL STREET TAXI F	RANK		
	IN	BOUND.				
	0	FF AND	EADVILLE TAXI RANK AT MADIBA STREET, LOAD PASSENGERS, TURN RIGHT TO ALF .L STREET, TURN LEFT TO LYELL STREET	RED	STREET, TURN LÉFT T	
	0	UTBOUN	ID.			
	JO	OIN CRA	ELL STREET TAXI RANK, TURN LEFT TO QI WSHAW ROAD, TURN RIGHT TO ALFRED S ) PASSENGERS, TURN RIGHT TO CEMETE	STREE	ET, TURN LEFT TO ILLI	NG ROAD, OFF LOAD
12.3	Ľ	YELL STI	REET TO PROVINCIAL HOSPITAL.			
	IN	BOUND.				
	TI Li P'	URN RIG EFT INTC ORT RO/	ELL STREET TAXI RANK, TURN LEFT INTO HT INTO PORT ROAD, OR FROM LYELL ST ) QUEEN STREET, TURN LEFT INTO LYELL AD, TURN LEFT INTO CARBINEER ROAD, T AL HOSPITAL TAXI RANK.	REET	', TURN LEFT INTO QU EET, TURN RIGHT INTO	EEN STREET, TURN D KING STREET INTO
	0	R				
			RT ROAD INTO HARRISMITH ROAD, TURN I ROAD, RIGHT INTO PROVINCIAL HOSPIT			) TURN LEFT INTO
	0	UTBOUN	ID.			
	C. M		OVINCIAL HOSPITAL TAXI RANK, TURN LE ER ROAD, INTO PORT ROAD, OR PROVINC I ROAD, INTO HOSPITAL ROAD, TURN RIG FURN LEFT INTO LYELL STREET, TURN RIG	IAL H	OSPITAL TAXI RANK, T TO HARRISMITH INTO	URN LEFT INTO PORT ROAD INTO KING

			transport Department: Transport Province of KwaZulu-Natal		GAZETTE LGKZNG63-2017- MAR REGION: ALL
1) 3)	Ap ID	plicant: SI NO. 611225	umber: APP0086210 KHUMALO 55471085 IKHWEZI LOCAL AND LONG DISTANCE TA	2) 4)	Gazette Number: LGKZNG63-2017-MAR Applicant Address: PO BOX 1840 PONGOLA KWAZULU NATAL
5)			nce Holder: NOT APPLICABLE PPLICABLE	6)	3170 Existing Licence Holder Address: NOT APPLICABLE
7)	Туј	pe of appli	cation: NEW OPERATING LICENCE	8)	Operating Licence Number: NOTAVAILABLE
9) 11)		hicle Type: gion: ZULL		10)	1 X 15 (SEATED) + 0 (STANDING)
12.1		<u> </u>	ANE TO PONGOLA.		
		FROM NC			PROCEED TO ONVERWACHT ROAD, AND TURN PONGOLA TAXI RANK AND RETURN.
12.2		FROM POI RETURN.	NGOLA TAXI RANK, TURN LEFT JOIN NAUE	DE ST	REET, TURN RIGHT TO ONVERWACHT AND
12.3		PONGOLA	TO PONGOLA SUGAR MILL.		
		3. FROM P MILL AND		, PRO	CEED AND TURN RIGHT TO PONGOLA SUGAR
12.4		BOARDER CROSSING PROCEED	NGOLA TAXI RANK, JOIN N2 TO GOLELA C POST AND RETURN TO THE CROSSING, T G (JOZINI TURN OFF), TURN LEFT JOINING TO KWASKIIEMELELE CROSS, TURN RIGH JASE TAXI RANK AND RETURN.	furn Jozi	LEFT JOIN N2, PROCEED TO INKONKONI NI ROAD AND PROCEED TO JOZINI TOWN,
12.5		PONGOLA	TO NONGOMA.		
					RIGHT INTO R66, PROCEED TO MAGUDU ED INTO ULUNDI CITY COMPLEX TAXI RANK
12.6		AND TURN TURN RIG	NGOLA TAXI RANK TURN LEFT INTO N2 AN I RIGHT TO R60 AND PROCEED TO VRYHE HT INTO CICIL EMME STREET, TURN LEFT TAXI RANK AND RETURN.	ID, R	GHT TO R66, PROCEED TO MAGUDU TOWN 69, TURN INTO CHURCH STREET IN VRYHEID, UTRECHT STREET AND PROCEED TO
12.7		PONGOLA	TO DURBAN.		
		, MTUBATI ALONG R6	UBA, EMPANGENI ÓN N2, LEAVING THE N2	2 AT N TON T	NG N2, TO GOGELA, PROCEED TO HLUHLUWE IOUNT EDGECOMBE, JOIN AND PROCEED TO ARGYLE ROAD, TURN RIGHT AT THE FIRST TO DURBAN TAXI RANK AND RETURN.
12.8		ROAD, TU R34, PRO(	RN LEFT INTO R33 TO PAULPIETTERSBUR	G, MF	CEED AND TURN LEFT JOIN COMMONDALE PEVANE, BLOEDRIVER, TURN RIGHT INTO ADENI ROAD, PROCEED TO N11, TURN RIGHT
12.9		PONGOLA	TO PIETERMARITZBURG		
		TO PAULP LEFT INTC ESTCOUR	IETTERSBURG, VRYHEID, BLOODRIVER, E FIRST ROBOTS AND PROCEED, TURN RIG	ound Ght I Urn	CEED TO COMMONDALE, TURN LEFT INTO R33, EE, JOIN R68 AND PROCEED TO N11, TURN NTO R74, TURN LEFT INTO N3, PROCEED TO OFF TO GREYTOWN ROAD, TURN RIGHT TO PROCEED TO CHURCH STREET AND

	transport           Department:           Transport           Province of KwaZulu-Natal	GAZETTE LGKZNG63-2017- MAR REGION: ALL
12.10	PONGOLA TO PEIT RETIEF.	
	FROM PONGOLA TAXI RANK, TURN RIGHT IN RETIEF TAXI RANK AND RETURN.	TO N2, PROCEED TO PIET RETIEF, TURN LEFT INTO PIET
12.11	N17, PROCEED TO BETHAL, TRICHARDT, KINF	TO N2, PROCEED TO PIET RETIEF, ERMELO, JOIN ROSS, LEANDRA, DEVON, SPRINGS, BENONI, GERMISTON, REET , TURN RIGHT INTO DEVILARS STREET AND TAXI RANK NO-2 AND RETURN
12.12	FROM AUTHORISED TAXI RANK IN IKHWEZI T ONLY. NO PICKING UP OR SETTING DOWN C	O POINTS WITHIN THE PROVINCE OF KWAZULU-NATAL F PASSENGERS EN ROUTE.

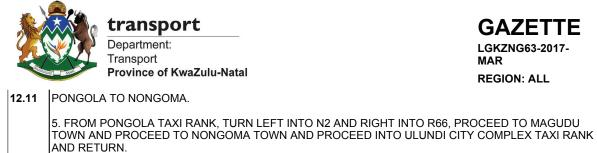
		<b>transport</b> Department: Transport Province of KwaZulu-Natal		GAZETTE LGKZNG63-2017- MAR REGION: ALL	
1)	Application N	lumber: APP0086211	2)	Gazette Number: LGKZNG63-2017-MAR	
	Applicant: NI ID NO. 53082 Association:		4)	Applicant Address: P.O. BOX 520 PONGOLA	
	Existing Lice ID NO. NOT A	nce Holder: NOT APPLICABLE APPLICABLE	6)	3170 <b>Existing Licence Holder Address:</b> NOT APPLICABLE	
7)	Type of appli	cation: NEW OPERATING LICENCE	8)	Operating Licence Number: NOTAVAILABLE	Ξ
9)	Vehicle Type	: MINIBUS	10)	1 X 14 (SEATED) + 0 (STANDING)	
11)	Region: ZULL	JLAND			
12.1		IANE TO PONGOLA.			
		OTSHANE TAXI RANK B TURN RIGHT TO P OCEED TO NAUDE STREET; TURN RIGHT		PROCEED TO ONVERWACHT ROAD, AND TU PONGOLA TAXI RANK AND RETURN.	IRN
12.2	FROM PO RETURN.	NGOLA TAXI RANK, TURN LEFT JOIN NAUE	DE ST	IREET, TURN RIGHT TO ONVERWACHT AND	
12.3	PONGOLA	A TO PONGOLA SUGAR MILL.			
		PONGOLA TAXI RANK, TURN LEFT JOIN N2 RETURN.	, PRC	DCEED AND TURN RIGHT TO PONGOLA SUG	AR
12.4	BOARDEF CROSSIN PROCEED		TURN GJOZI	I LEFT JOIN N2, PROCEED TO INKONKONI INI ROAD AND PROCEED TO JOZINI TOWN,	
12.5	PONGOLA	A TO DURBAN.			
	, MTUBAT ALONG R	UBA, EMPANGENI ON N2, LEAVING THE N2	2 AT N	ONG N2, TO GOGELA, PROCEED TO HLUHLU MOUNT EDGECOMBE, JOIN AND PROCEED TO ARGYLE ROAD, TURN RIGHT AT THE FIR: F TO DURBAN TAXI RANK AND RETURN.	
12.6	ROAD, TU R34, PRO	IRN LEFT INTO R33 TO PAULPIETTERSBUR	RG, M	CEED AND TURN LEFT JOIN COMMONDALE IPEVANE, BLOEDRIVER, TURN RIGHT INTO DADENI ROAD, PROCEED TO N11, TURN RIGH	ΗT
12.7	PONGOLA	A TO PIETERMARITZBURG			
	TO PAULF LEFT INTO ESTCOUF	PIETTERSBURG, VRYHEID, BLOODRIVER, D D FIRST ROBOTS AND PROCEED, TURN RI	ound Ght I Turn	CEED TO COMMONDALE, TURN LEFT INTO F DEE, JOIN R68 AND PROCEED TO N11, TURN INTO R74, TURN LEFT INTO N3, PROCEED TO OFF TO GREYTOWN ROAD, TURN RIGHT TO D PROCEED TO CHURCH STREET AND	0
12.8	PONGOLA	TO PEIT RETIEF.			
		NGOLA TAXI RANK, TURN RIGHT INTO N2, AXI RANK AND RETURN.	PRO	CEED TO PIET RETIEF, TURN LEFT INTO PIE	Т
12.9	N17,PROC PROCEED	NGOLA TAXI RANK, TURN RIGHT INTO N2, CEED TO BETHAL, TRICHARDT, KINROSS, I O TO M1, TURN LEFT INTO RISSIK STREET O INTO JOHANNESBURG PARK CITY TAXI F	LEAN , TUR	IDRA, DEVON, SPRINGS, BENONÍ, GERMISTO RN RIGHT INTO DEVILARS STREET AND	DN,
12.1		THORISED TAXI RANK IN IKHWEZI TO POIN D PICKING UP OR SETTING DOWN OF PASS		VITHIN THE PROVINCE OF KWAZULU-NATAL GERS EN ROUTE.	

GAZETTE

LGKZNG63-2017-

**REGION: ALL** 

MAR

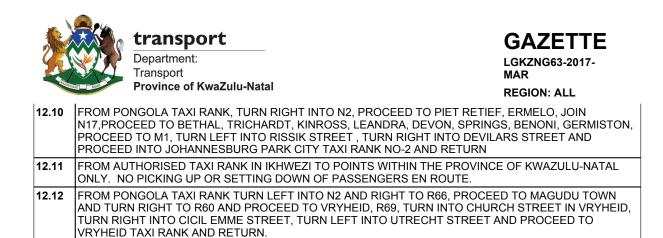


	AND RETURN.
12.12	FROM PONGOLA TAXI RANK TURN LEFT INTO N2 AND RIGHT TO R66, PROCEED TO MAGUDU TOWN
	AND TURN RIGHT TO R60 AND PROCEED TO VRYHEID, R69, TURN INTO CHURCH STREET IN VRYHEID,
	TURN RIGHT INTO CICIL EMME STREET, TURN LEFT INTO UTRECHT STREET AND PROCEED TO
	VRYHEID TAXI RANK AND RETURN.

				transport Department: Transport Province of KwaZulu-Natal		GAZETTE LGKZNG63-2017- MAR REGION: ALL
	1)	) Application Number: APP0086219		lumber: APP0086219	2)	Gazette Number: LGKZNG63-2017-MAR
3) Applicant: TM NTOMBELA ID NO. 6506305374084 Association: HLUHLUWE L.AND L.DIST. TAXI OV		05374084	4)	Applicant Address: PO BOX 668 HLUHLUWE		
ASS. 5) Existing Licence ID NO. NOT APPL		isting Lice	nce Holder: NOT APPLICABLE PPLICABLE	6)	3960 <b>Existing Licence Holder Address:</b> NOT APPLICABLE	
	7)	Ту	ype of application: NEW OPERATING LICENCE		8)	Operating Licence Number: NOTAVAILABLE
	9)		hicle Type		10)	1 X 15 (SEATED) + 0 (STANDING)
	,		U	HANYAKUDE		
	12.1			HLUWE TAXI RANK TO POINT WITHIN THE DOWN OF PASSENGERS EN ROUTE.	PRO\	VINCE OF KZN ONLY. NO PICKING UP OR
	12.2		HLUHLUW	/E TO MTUBATUBA.		
FROM HLUHLUWE TOWN, TURN RIGHT INTO R22 ROAD, PASS MKONGE FARM, TURN I ROAD, PASS BUSHLANDS AREA, MFEKAYI, CHARTERS CREEK, SHIKISHELA AREA, TU R618 ROAD TO MTUBATUBA TOWN TAXI RANK AND RETURN USING THE SAME ROUTE		REEK, SHIKISHELA AREA, TURN LEFT ONTO				
	12.3		HLUHLUW	/E TO EMPANGEN.		
I FROM HLUHLUWE TURN RIGHT ONTO R22 ROAD PASS MKONGE FARM, TURN LEFT ONTO N2 R PROCEED TO MTUBA, KWAMSANE, MFOLOZI, MBONAMBI AREA, TURN RIGHT ONTO D249 NSELE ROAD, PROCEED ONTO D342 ROAD, RICHARDSBAY, TURN RIGHT ONTO N2 ROAD, PASS NSEZI F TURN RIGHT ONTO R102 ROAD, PASS EMPANGENI RAIL AND BACK.			I AREA, TURN RÍGHT ONTO D249 NSELENI RN RIGHT ONTO N2 ROAD, PASS NSEZI RIVER,			
			HLUHLUV	ve - Durban.		
2207TM2206LS10146451,KZNBRCEMP000054632 FROM HLUHLUWE TOWN, USING THE SAME ROUTE AS ABOVE ON N2 ROAD, PASS EMPANGE DLANGEZWA, ON R102 ROAD PASS MTHUNZINI TURN LEFT ONTO R66 ROAD, GINGINDLOVU F TO DOKODWENI, TURN RIGHT ONTO N2 ROAD, TURN LEFT TO TUGELA PLAZA AND RIGHT ON ROAD MADADENI, PROCEED TO N2 ROAD, TURN RIGHT ONTO R74 ROAD, TURN RIGHT ONTO ROAD, PROCEED ONTO R102 ROAD, PASS ESHAKA VILLAGE, PROCEED ONTO M4 ROAD BALLA PROCEED ONTO N2 ROAD, PASS M43 ROAD TONGAAT, TURN LEFT ONTO M41 ROAD, UMHLAI ROCKS, RIGHT TO M17 ROAD BEREA CENTRE AND BACK. 2207TM22077Z10146452,KZNBRCEMP000056433		FT ONTO R66 ROAD, GINGINDLOVU PROCEED FT TO TUGELA PLAZA AND RIGHT ONTO 258 ONTO R74 ROAD, TURN RIGHT ONTO D233 AGE, PROCEED ONTO M4 ROAD BALLITO, TURN LEFT ONTO M41 ROAD, UMHLANGA				
			HLUHLUW	/E TO MKUZE		
		FROM HLUHLUWE TOWN, TURN ONTO R22 ROAD, TURN LEFT ONTO N2 ROAD, PASS NGWENI MHLOSINGA, BAYALA, TURN RIGHT TO MKHUZE TAXI RANK AND BACK.				
			HLUHLUW	/E - GAUTENG.		
		2207TM1205GJ10146453,KZNBRCEMP0000056434 FROM HLUHLUWE TOWN, TURN RIGHT ONTO R22 ROAD, TURN RIGHT ONTO N2 ROAD, PASS MKUZI PONGOLA, PIET RETIEF, PROCEED ONTO R29 ROAD, PASS EMELO, BETHAL, KINROSS, LEANDRA, TURN LEFT ONTO R29 ROAD, TURN RIGHT ONTO N17 ROAD, PASS SPRINGS, BRAKPAN TOLL PLAZA PROCEED AND PASS GERMISTON, TURN LEFT ONTO N3 ROAD, TURN LEFT ONTO N17 ROAD PASS CLEVELAND, TURN LEFT ONTO RISSIK STREET, TURN RIGHT ONTO DEVILLIERS STREET, LEFT ONT WANDERERS STREET, ENTERING PARK CITY RANK AND RETURN.				SS EMELO, BETHAL, KINROSS, LEANDRA, DAD, PASS SPRINGS, BRAKPAN TOLL PLAZA, ROAD, TURN LEFT ONTO N17 ROAD PASS GHT ONTO DEVILLIERS STREET, LEFT ONTO

-	<b>20</b> 44			
		transport		GAZETTE
SA		Department: Transport		LGKZNG63-2017-
	AND A	Province of KwaZulu-Natal		MAR REGION: ALL
12.4	DLANGEZ TO DOKO ROAD MA ROAD, PF PROCEEI	UHLUWE TOWN, USING THE SAM ZWA, ON R102 ROAD PASS MTHUN DOWENI, TURN RIGHT ONTO N2 RC ADADENI, PROCEED TO N2 ROAD, ROCEED ONTO R102 ROAD, PASS D ONTO N2 ROAD, PASS M43 ROA RIGHT TO M17 ROAD BEREA CENT	IZINI TURN LEFT ONTO R66 ROAL DAD, TURN LEFT TO TUGELA PLA TURN RIGHT ONTO R74 ROAD, T ESHAKA VILLAGE, PROCEED ON D TONGAAT, TURN LEFT ONTO M	D, GINGINDLOVU PROCEED ZA AND RIGHT ONTO 258 URN RIGHT ONTO D233 TO M4 ROAD BALLITO,
12.5		UHLUWE TOWN, TURN ONTO R22 IGA, BAYALA, TURN RIGHT ONTO .		
12.6	FROM HL PONGOL/ TURN LEI PROCEEI CLEVELA	UHLUWE TOWN, TURN RIGHT ON A, PIET RETIEF, PROCEED ONTO F FT ONTO R29 ROAD, TURN RIGHT D AND PASS GERMISTON, TURN L ND, TURN LEFT ONTO RISSIK STR ERS STREET, ENTERING PARK CI	TO R22 ROAD, TURN RIGHT ONT( R29 ROAD, PASS EMELO, BETHAL ONTO N17 ROAD, PASS SPRINGS EFT ONTO N3 ROAD, TURN LEFT EET, TURN RIGHT ONTO DEVILLI	D N2 ROAD, PASS MKUZE, ., KINROSS, LEANDRA, S, BRAKPAN TOLL PLAZA, ONTO N17 ROAD PASS
12.7	NHLWATI	HI TO HLUHLUWE TAXI RANK.		
	P475 PAS NGANWIN	ILWATHI CLINIC P451 ROAD PASS SS ZIBAYENI TRIBAL, NGODINI ARE NI ONTO R22 ROAD PASS SIMOLO D AND PASS MKONGE FARM TO F	A AND PASS ZIFUNDENI MÁCABI AREA TREE LODGE UMZINENE R	JZELA AND TURN LEFT AT
12.8	HLUHLUV	VE TAXI RANK TO HLABISA.		
	CROSS N ZIEUNDE TURN LEI WELA RI\	UHLUWE TAXI RANK TURN RIGHT 12 ROAD PASS TREE LODGE KWAS NI SCHOOL NGOODINI AREA, EZIE FT ONTO P475 PASS NHLWATHI C VER AND INZIMANENI RIVER PROO THE SAME ROUTE.	SIMOLO AND TURN RIGHT ONTO AYENI TRIBAL, PASS KWESAMAT LINIC, PROCEED AND PASS SOKI	P475 ROAD PASS THONGA, KWATEBA AND ESIMBONE STORE CROSS
		VE TAXI RANK TO NONGOMA TAXI	RANK.	
	LODGE T MTHWAD ROAD PA	UHLUWE TURN RIGHT TO R22 RO URN RIGHT ONTO P475 ROAD PAS DANA STORE, EVUKANE AREA CR SS MVULAZI AREA, BHEKUMTHET GAME ROUTE.	SS ZIFUNDENI NGODINI AREA ZIB OSS IWELA RIVER AND PROCEE	AYENI TRIBAL, D TURN RIGHT ONTO R618
12.10	HLUHLUV	VE TO MBAZWANE TAXI RANK.		
	PROCEEL	UHLUWE TAXI RANK TURN LEFT ( D ONTO R22 ROAD. PASS FALSE I IVER PROCEED ONTO R22 ROAD	BAY, KWAKAAS, MDUKU, AND MN	QOBOKAZI PASS LOWER
12.11	.MNQOBC	OKAZI TO HLUHLUWE TAXI RANK		
	MAKHASA	NQOBOKAZI INTO R22 ROAD PASS A TRIBAL, PROCEED AND PASS IS ND RETURN TO THE SAME ROUTE	BHIAYI RIVER, KWAKAAS FARM,	
12.12	NOMPON	NDO TO HLUHLUWE TAXI RANK.		
	MAZINYW	OMPONDO STORE ONTO D856 PAS VENI, KWABHEJANE, MGANWINI, K ND CROSS N2 ROAD MKONGE FA	WASIMOLO AND CROSS UM ZINE	NE RIVER PASS TREE

			<b>transport</b> Department: Transport Province of KwaZulu-Natal		GAZETTE LGKZNG63-2017- MAR REGION: ALL	
1)	Ap	plication N	lumber: APP0086221	2)	Gazette Number: LGKZNG63-2017-MAR	
	Ap ID	plicant: RI NO. 57051	M SITHOLE	4)	Applicant Address: PO BOX 1266 PONGOLA	
		<b>Existing Licence Holder:</b> NOT APPLICABLE D NO. NOT APPLICABLE		6)	3170 <b>Existing Licence Holder Address:</b> NOT APPLICABLE	
7)	Ту	pe of appli	cation: NEW OPERATING LICENCE	8)	Operating Licence Number: NOTAVAILABLE	:
9)	Ve	hicle Type	: MINIBUS	10)	1 X 15 (SEATED) + 0 (STANDING)	
11)	Re	gion: ZULI	JLAND			
12.1		NCONTSH	IANE TO PONGOLA.			
			OTSHANE TAXI RANK B TURN RIGHT TO P OCEED TO NAUDE STREET; TURN RIGHT		PROCEED TO ONVERWACHT ROAD, AND TU PONGOLA TAXI RANK AND RETURN.	RN
12.2		FROM PO RETURN.	NGOLA TAXI RANK, TURN LEFT JOIN NAUE	DE ST	TREET, TURN RIGHT TO ONVERWACHT AND	
12.3		PONGOLA	A TO PONGOLA SUGAR MILL.			
		MILL AND	RETURN.		CEED AND TURN RIGHT TO PONGOLA SUG	٩R
12.4		BOARDEF CROSSIN PROCEEL	NGOLA TAXI RANK, JOIN N2 TO GOLELA C R POST AND RETURN TO THE CROSSING, G (JOZINI TURN OFF), TURN LEFT JOINING D TO KWASKIIEMELELE CROSS, TURN RIGI NASE TAXI RANK AND RETURN.	furn Jozi	I LEFT JOIN N2, PROCEED TO INKONKONI INI ROAD AND PROCEED TO JOZINI TOWN,	
12.5		PONGOLA	A TO NONGOMA.			
					RIGHT INTO R66, PROCEED TO MAGUDU ED INTO ULUNDI CITY COMPLEX TAXI RANK	
12.6		PONGOLA	A TO DURBAN.			
		, MTUBAT ALONG R ROBOTS,	PONGOLA TAXI RANK, TURN RIGHT INTO AND ALONG N2, TO GOGELA, PROCEED TO HLUHLUWE ATUBA, EMPANGENI ON N2, LEAVING THE N2 AT MOUNT EDGECOMBE, JOIN AND PROCEED R67, TURN RIGHT AT THE FIRST INTERSECTION TO ARGYLE ROAD, TURN RIGHT AT THE FIRST S, PROCEED TO UMGENI ROAD AND TURN RIGHT TO DURBAN TAXI RANK AND RETURN.			
12.7		ROAD, TU R34, PRO	IRN LEFT INTO R33 TO PAULPIETTERSBUR	lg, Mf	CEED AND TURN LEFT JOIN COMMONDALE PEVANE, BLOEDRIVER, TURN RIGHT INTO ADENI ROAD, PROCEED TO N11, TURN RIGH	łT
12.8		PONGOLA	A TO PIETERMARITZBURG			
	FROM PONGOLA TAXI RANK, TURN RIGHT INTO N2, PROCEED TO COMMONDALE, TURN LEFT INTO R TO PAULPIETTERSBURG, VRYHEID, BLOODRIVER, DUNDEE, JOIN R68 AND PROCEED TO N11, TURN LEFT INTO FIRST ROBOTS AND PROCEED, TURN RIGHT INTO R74, TURN LEFT INTO N3, PROCEED TO ESTCOURT, MOOIRIVER, HOWICK, PROCEED AND TURN OFF TO GREYTOWN ROAD, TURN RIGHT TO THE FIRST ROBOTS INTO PIETERMARITZBURG CITY AND PROCEED TO CHURCH STREET AND RETURN.			) )		
12.9		PONGOLA	TO PEIT RETIEF.			
			NGOLA TAXI RANK, TURN RIGHT INTO N2, AXI RANK AND RETURN.	PROC	CEED TO PIET RETIEF, TURN LEFT INTO PIE	Г



		<b>transport</b> Department: Transport Province of KwaZulu-Natal		l	GAZETTE .GKZNG63-2017- MAR REGION: ALL
1)	Application N	Jumber: APP0086222	2)	Gazette Number: LGK	ZNG63-2017-MAR
3)	Applicant: RI ID NO. 57051	M SITHOLE	4)	Applicant Address: PO BOX 1266 PONGOLA	
5)	Existing Lice ID NO. NOT A	nce Holder: NOT APPLICABLE APPLICABLE	6)	3170 Existing Licence Hold NOT APPLICABLE	er Address:
7)	Type of appli	cation: NEW OPERATING LICENCE	8)	Operating Licence Nu	mber: NOTAVAILABLE
9) 11)	Vehicle Type Region: ZUL		10)	1 X 13 (SEATED) + 0 (\$	STANDING)
, 12.1		IANE TO PONGOLA.			
		OTSHANE TAXI RANK B TURN RIGHT TO P OCEED TO NAUDE STREET; TURN RIGHT			
12.2	PROM PONGOLA TAXI RANK, JOIN N2 TO GOLELA CROSSING, TURN LEFT PROCEED TO GOLELA BOARDER POST AND RETURN TO THE CROSSING, TURN LEFT JOIN N2, PROCEED TO INKONKONI CROSSING (JOZINI TURN OFF), TURN LEFT JOINING JOZINI ROAD AND PROCEED TO JOZINI TOWN, PROCEED TO KWASKIIEMELELE CROSS, TURN RIGHT INTO MANGUZI ROAD AND PROCEED INTO KWANGANASE TAXI RANK AND RETURN.				
12.3	5. FROM F TOWN AN	PONGOLA TO NONGOMA. 5. FROM PONGOLA TAXI RANK, TURN LEFT INTO N2 AND RIGHT INTO R66, PROCEED TO MAGUDU TOWN AND PROCEED TO NONGOMA TOWN AND PROCEED INTO ULUNDI CITY COMPLEX TAXI RANK AND RETURN.			
12.4	AND TURI	NGOLA TAXI RANK TURN LEFT INTO N2 AN N RIGHT TO R60 AND PROCEED TO VRYHE GHT INTO CICIL EMME STREET, TURN LEFT TAXI RANK AND RETURN.	EID, R	69, TURN INTO CHURC	H STREET IN VRYHEID,
12.5	ROAD, TU R34, PRO	NGOLA TAXI RANK, TURN RIGHT INTO N2, IRN LEFT INTO R33 TO PAULPIETTERSBUF CEED AND TURN LEFT TO UTRECHT, JOIN VCASTLE TAXI RANK AND RETURN.	RG, M	PEVANE, BLOEDRIVER	, TURN RIGHT INTO
12.6	PONGOLA	A TO PIETERMARITZBURG			
	FROM PONGOLA TAXI RANK, TURN RIGHT INTO N2, PROCEED TO COMMONDALE, TURN LEFT INTO R33 TO PAULPIETTERSBURG, VRYHEID, BLOODRIVER, DUNDEE, JOIN R68 AND PROCEED TO N11, TURN LEFT INTO FIRST ROBOTS AND PROCEED, TURN RIGHT INTO R74, TURN LEFT INTO N3, PROCEED TO ESTCOURT, MOOIRIVER, HOWICK, PROCEED AND TURN OFF TO GREYTOWN ROAD, TURN RIGHT TO THE FIRST ROBOTS INTO PIETERMARITZBURG CITY AND PROCEED TO CHURCH STREET AND RETURN.				
12.7	PONGOLA	A TO PEIT RETIEF.			
		NGOLA TAXI RANK, TURN RIGHT INTO N2, AXI RANK AND RETURN.	PRO	CEED TO PIET RETIEF,	TURN LEFT INTO PIET
12.8	N17,PROC PROCEEL	FROM PONGOLA TAXI RANK, TURN RIGHT INTO N2, PROCEED TO PIET RETIEF, ERMELO, JOIN N17,PROCEED TO BETHAL, TRICHARDT, KINROSS, LEANDRA, DEVON, SPRINGS, BENONI, GERMISTON, PROCEED TO M1, TURN LEFT INTO RISSIK STREET, TURN RIGHT INTO DEVILARS STREET AND PROCEED INTO JOHANNESBURG PARK CITY TAXI RANK NO-2 AND RETURN			
12.9		THORISED TAXI RANK IN IKHWEZI TO POIN O PICKING UP OR SETTING DOWN OF PAS			OF KWAZULU-NATAL
12.1	FROM PO RETURN.	NGOLA TAXI RANK, TURN LEFT JOIN NAUI	DE ST	REET, TURN RIGHT TO	ONVERWACHT AND

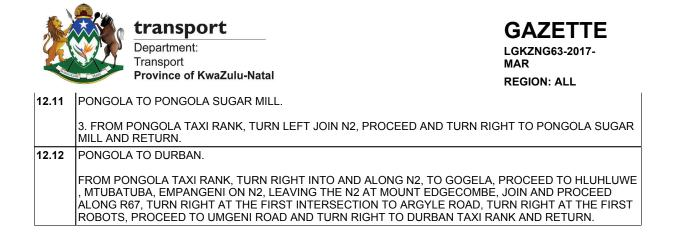


	Image: style="text-align: center;">transport         Department:         Transport         Province of KwaZulu-Natal		GAZETTE LGKZNG63-2017- MAR REGION: ALL
1)	Application Number: APP0086223	2)	Gazette Number: LGKZNG63-2017-MAR
	Applicant: RS NCWANE ID NO. 7908045391080 Association: VULAMEHLO TAXI OWNERS ASSOCIATION	4)	Applicant Address: BOX 413 SCOTTBURGH 4180
	Existing Licence Holder: NOT APPLICABLE ID NO. NOT APPLICABLE	6)	Existing Licence Holder Address: NOT APPLICABLE
7)	Type of application: NEW OPERATING LICE	ENCE 8)	Operating Licence Number: NOTAVAILABLE
9)	Vehicle Type: MINIBUS	10)	1 X 15 (SEATED) + 0 (STANDING)
11)	Region: UGU-OGWINI		



## transport

Department: Transport **Province of KwaZulu-Natal** 



LGKZNG63-2017-MAR

**REGION: ALL** 

12.1 UMKOMAAS TO DURBAN

FROM THE TAXI RANK IN UMKOMAAS DRIVE ALONG PATTERSON STREET BECOMING HARVEY ROAD TURN LEFT INTO MOODIE STREET THEN CONTINUE AND TURN RIGHT INTO R102 FROM SCOTTBURGH, AND PROCEED STRAIGHT ALONG R102 NORTH PASSING IIFRACOMBE, AND EITHER TURN LEFT INTO P491 WHICH LEADS TO N2 FREEWAY TOWARDS NORTH.

ALTERNATIVELY.

FOR THE PURPOSES OF SETTING DOWN PASSENGERS EN ROUTE CONTINUE ALONG R102. TURN LEFT INTO R603 (KINGSWAY/WINKLESPRUIT) AND RIGHT INTO N2 ON RAMP PROCEED ALONG N2 FREEWAY THEN LEFT INTO SEADOONE ROAD DOONSIDE OFF RAMP AFTER SETTING DOWN PASSENGERS AT A DESIGNATED AREA DRIVE BACK TO N2 FREEWAY NORTHWADS. TURN LEFT INTO ADAMS ROAD OFF RAMP AND LEFT INTO LEWIS DRIVE THEN LEFT AGAIN INTO ADAMS ROAD IN AMANZIMTOTI. TURN RIGHT INTO KINGSWAY R102 AND LEFT INTO ADAMS ROAD AND THEN DRIVE BACK INTO N2 FREEWAY.

ALTERNATIVELY,

TURN LEFT INTO MOSS KOLNIC DRIVE, RIGHT INTO R102 KINGSWAY AND THEN PROCEED ALONG R102 PASSING KINGSWAY HISPITAL. LEFT INTO HEATHER ROAD AND LEFT AGAIN INTO DICKENS ROAD THEN RIGHT INTO N2 FREEWAY NORTHWARDS AND CONTINUED DRIVING ALONG THE FREEWAY. ON ARRIVAL AT PROSPECTON TURN LEFT INTO JOYNER ROAD BECOMING JEFFELS ROAD AND PROCEED ALONG THEN TURN RIGHT INTO WILCOX ROAD M35 AND THEN TURN RIGHT INTO PROSPECTON ROAD THEN LEFT INTO N2 FREEWAY NORTHWARDS AND PROCEED ALONG TOWARDS DURBAN.

ALTERNATIVELY.

TURN LEFT INTO PROSPECTON ROAD AND RIGHT INTO OLD MAIN ROAD AND RIGHT INTO PRINCE MCWAYIZENI DRIVE. TURN RIGHT INTO M30 THEN JOIN R102 SOUTH COAST ROAD TOWARDS MEREBANK THEN DURBAN.

ALTERNATEVELY,

FROM OLD MAIN ROAD IN ISIPINGO AREA TURN RIGHT INTO RANA ROAD THEN THEN LEFT INTO R102 TOWARDS DURBAN. PROCEED ALONG AND JOIN M4 INKOSI ALBERT LUTHULI AND CONTINUE DRIVING ALONG M4, OR TURN LEFT INTO AN OFF RAMP NEAR CLAIRWOOD HORSE RACE COURSE AND PROCEED ALONG HIMALAYAS ROAD THEN TURN RIGHT INTO R102 SOUTH COAST ROAD THEN CARRY ON ALONG R102 SOUTH COAST ROAD.

ALTERNATIVELY,

TURN RIGHT INTO QUALITY STREET IN JACOBS EITHER TURN LEFT INTO M4 INKOSI ALBERT OR PRECEED ALONG QUALITY STREET THEN TURN LEFT INTO BALFOR ROAD BECOMING JACOBS ROAD THEN RIGHT INTO M4 ON RAMP AND DRIVE ALONG TOWARDS DURBAN. ALONG SOUTH COAST ROAD R102 EITHER. (A) TURN LEFT INTO M7 / EDWIN SWALES DRIVE THEN RIGHT INTO R102 UMBILO DIRECTION AND

PROCEED ALONG R102N BECOMING UMBILO ROAD AND FINALLY TURN RIGHT INTO BEREA AND JOIN WEST STREET..

(B) PROCEED AND JOIN WISLEY ROAD TOWARDS MAYDON WARF THEN JOIN MYDON ROAD AND TURN LEFT INTO M11 / MOORE ROAD.

(C)LEFT INTO M7 RIGHT ON M5 TOWARDS UMBILO DIRECTION AGAIN INTO UMBILO ROAD BECOMING THEN DRIVE FORWARD AS STATED IN PARAGRAPH 9A0 ABOVE.

	transport         Department:         Transport         Province of KwaZulu-Natal	GAZETTE LGKZNG63-2017- MAR REGION: ALL
12.2	DUDUDU TO DURBAN	
	FROM DUDUDU TAXI RANK PICK-UP PASSENGERS FROM ALL MAIN SUCI UNMARKED ROADS, THEN DRIVE ALONG ROAD NUMBER P77 BECOMING P197/3 TURN RIGHT INTO ROAD NUMBER P78 THEN LEFT INTO N2 FREE DRIVE ALONG AS STATED IN ROUTE1 ABOVE.	9 P77/ 0 WHICH BECOMES
	ALTERNATIVELY: ALONG P197/3 TURN RIGHT INTO P188 THEN LEFT INTO N2 FREEWAY N STATED IN ROUTE 1 ABOUVE.	ORTH AND PROCEED AS
	REVERSE ROUTE: FROM NUMBER 68A IN DURBAN DRIVE BACKWARDS AS STATED ABOVE FREEWAY EITHER TURN RIGHT INTO ROAD NUMBER P188 OR TAKE AN O JOIN ROAD NUMBER P78 TOWARDS THE LEFT THEN DRIVE BACK TO TH SAME FORWARD ROUTE.	OFF RAMP AT UMKOMAAS AND
12.3	FROM PICK-UP POINTS IN SETTLEMENTS SUCH AS VISHAVISHA, MOSHA DRIVE ALONG MARKED AND UNMARKED ROADS SUCH AS D965, D970, D INTO RAD NUMBER P77 THEN DRIVE ALONG AS STATED IN ROUTE 2 ABO POINT.	1101, ETC PROCEED ALONG
	REVERSE ROUTE : FROM RANK NUMBER 68A IN DURBAN DRIVE BACKWARDS AS STATED IN ABOVE THEN PROCEED BACK TO THE DIFFERENT PICK-UP POINTS MEN POINTS.	
12.4	FROM PICK-UP POINTS IN MARKED AND UNMARKED ROADS SUCH AS DE ETC. AND PROCEED ALONG ROAD NUMBER P77 AND DRIVE ALONG AS S THE DESTINATION POINTS.	
	REVERSE ROUTE : FROM PICK-UP NUMBER 68A IN DURBAN DRIVE BACKWARDS AS STATED ABOVE THEN FOLLOW THE DIRECTION AS GIVEN IN ROUTE 4 BACK TO A	
12.5	TSHEKOMBE DUDUDU TO UMZINTO	
	FROM PICK-UP POINTS IN SETTLEMENTS SUCH AS ESIKEBHENI, QIKO, L THEN TRAVEL ALONG MARKED AND UNMARKED ROADS SUCH AS D1109 ALONG ROAD NUMBER P77 AND PICK-UP PASSENGERS AT EMSAHWENI ALONG ROAD NUMBER P77/0 AND JOIN ROAD NUMBER P197/3 WHICH LE TAXI RANK AT THE CORNER PF P197/3 AND P188 THEN SET DOWN PASS UMZINTO. DRIVE ALONG P197 /3 BECOMING MAIN ROAD IN UMZINTO AN NUMBER R16 AND DRIVE BACK USING MAIN ROAD AND THEN RIGHT INT	D), D1068, D1069, ETC, PROCEED TAXI RANK THEN DRIVE EADS TO AMANDAWE JUCTION ENGERS OF DERPARTING TO ID TURN RIGHT INTO ROAD
	REVERSE ROUTE.	
	FROM UMZINTO TAXI RANK TURN RIGHT INTO MAIN ROAD BECOMING R DRIVE BACKWARDS USING THE SAME FORWARD ROUTE.	OAD NUMBER P 197 /3 THEN
12.6	VULINDLELA RURAL AREA TO UMKOMAAS	
	FROM PICK-UP POINTS IN ALL SETTLEMENTS IN VULINDLELA AREA AND UNMARKED ROADS SUCH AS D963, D152, D736, ETC THEN PROCEED AL AND / OR D1112 TOWARDS DUDUDU PICK-UP PASSENGERS AT TSHENK TAXI RANK THEN DRIVE BACKWARDS ALONG THE SAME ROADS. FROM RIGHT INTO ROAD NUMBER P197 /3 THEN LEFT INTO ROAD NUMBERP78 THEN RIGHT INTO ROBINSON STREET AND LEFT INTO BISSET STREET T PATTERSON STREET AND BISSET STREEET IN UMKOAAS TAXI RANK.	ONG CROWDER MAIN ROAD OMBE AREA AND EMSAHWENI CROWDER MAIN ROAD TURN AND PROCEED STRAIGHT
	REVERSE ROUTE: FROM UMKOMAAS TAXI RANK JOIN PATTERSON STREET BECOMING MA PROCEED ALONG JOINING ROAD NUMBER P78 EITHER TURN RIGHT INT PROCEED ALONG ROAD NUMBER P78 AND TURN RIGHT INTO P197/ 3 TH ROAD USING THE SAME FORWARD ROUTE IN REVERSE.	O CALENDULA AVENUE THEN

		<b>transport</b> Department: Transport		GAZETTE LGKZNG63-2017- MAR
ALCOLO .	Acting Statil	Province of KwaZulu-Natal		REGION: ALL
12.7	AMANDA	WE TO DURBAN		
		/ANDAWE JUCTION TAXI RANK PR IS NORTH AND DRIVE ALONG AS S		N LEFT INTO N2 FREEWAY
		ATIVELY: //ANDAWE JUNCTION TAXI RANK F JMBER P78 THEN LEFT INTO N2 FF		
	-	ATIVELY: MANDAWE JUNCTION TAXI RANK F ER PASSING SAPPI THEN MAGABI		
12.8	AMAHLO	NGWA TO SCOTTBURGH		
	TO THE M SCOTTBU DESTINA REVERSI	CK-UP POINTS IN AMAHLONGWA F MAIN ROAD NUMBER P197/3, TUR JRGH DIRECTION THEN FOLLOW TION POINTS E ROUTE:	N LEFT INTO ROAD NUMBER P18 THR ROUTE AS STATED IN ROUT	88 BECOMING R102 E 12 ABOVE TO BOTH
		S THE REVERSE ROUTE IN 12 ABO -UP POINTS USING THE SAME FO		
12.9	AMANDA	WE TO DURBAN		
	DIRECTIO	MANDAWE JUCTION TAXI RANK PR ON TURN LEFT INTO R102 UMKOM O THE DESTINATION POINTS USIN	AAS PROCEED ALONG R102 PAS	SSING IIFRACOMBE THEN
	ALTERNA	ATIVELY.		
	INTO N2 BECOMIN STREET, PASSING	ANDAWE JUCTION TAXI RANK PR FREEWAY NORTH AND DRIVE ALC NG MACLEAN STREET THEN TURN TURN LEFT INTO MOODIE STREE I IFRACOMBE THEN UMGABABA C N 1 ABOVE.	NG AS STATED ABOVE IN ROUT RIGHT INTO PATTERSON STREE I THE RIGHT INTO R102 FROM S	E 1 CARRY ON WITH P78 ET BECOMING HARVEY COTTBURGH. AFTER
	REVERSI 1 ABOVE DRIVE BA	E ROUTE FROM RANK NUMBER 68 THEN ALONG N2 FREEWAY EITHE ACKWARDS USING THE SAME FOR FT INTO R102 SCOTTBURGH THEN	R TAKE AN OFF RAMP AT UMKC WARD ROUTE IN REVERSE TO 1	OMAAS AND JOIN P78 THEN THE STARTING POINT OR
12.10	UMKOMA	AAS TO UMGABABA.		
	THEN TU	IE TAXI RANK IN UMKOMAAS DRIV RN LEFT INTO MOODIE STREET A PASSING IIFRACOMBE THEN ARRIV	ND RIGHT INTO R102 FROM SCO	
		E ROUTE: TAXI RANK IN UMGABABA JOIN R1	02 THEN DRIVE ALONG BACK TO	) THE STARTING POINT.
12.11	TURN BA	L PICK-UP POINTS ALONG ALL MA CK AT AMANDAWE JUCTION CORI RRIVING AT A DESTINATION POINT	NER OF P197/ 3 AND P188 THEN	
		E ROUTE: IE TAXI RANK IN UMZINTO DRIVE I	BACKWARDS THEN PROCEED AL	ONG TO ALL THE PICK-UP
12.12	-	L PICK-UP POINTS ALONG ALL MA LLOW THE ROUTE TO THE DESTIN		PROCEED ALONG P197/ 3
		E ROUTE SAME REVERSE ROUTE THEN PR	OCEED ALONG TO ALL THE PICH	K-UP POINTS.

		transport Department: Transport Province of KwaZulu-Nata	1	GAZETTE LGKZNG63-2017- MAR REGION: ALL
12.13	AND PRO INTO RO/ UMKOMA LEFT INT	OCEED ONTO AMAHLONGW AD NUMBER P78. CONTINU AS P78 BECOMES MACLEA	RIGHT INTO ROAD NUMBER P197/ 3 PASS /A AREA STILL TRAVELLING ALONG THE /E ALONG AND PASS CRAIGIEBURN AND AN STREET THEN TURN RIGHT INTO ROE RK IN THE TAXI RANK AT THE CORNER C	SAME ROAD, TURN RIGHT ON ARRIVAL AT BINSON STREET AND THEN
	FROM TH		OCEED ALONG PATTERSON STREET BE D DRIVE BACKWARDS TO THE STARTING	
12.14	SCOTTBL	JRGH TO ISIPINGO.		
	PARK RY USING T LEFT INT NUMBER FREEWA ABOVE. A WILCOX	NE CONTINUE ALONG PAS HE SAME FORWARD ROUT O R102 SCOTTBURGH BEC P197/ 3 PASSING AMAHLO Y NORTH TOWARDS AMAN ALONG N2 FREEWAY TURN ROAD M35 LEFT INTO PRO	ROCEED ALONG AIRTH STREET THEN TU SSING UMKOMAAS THEN IIFRACOMBE AN TE IN 1 OR ALTERNATIVELY, ALONG ON F COMING P188 DRIVE STRAIGHT AND TUR NGWA AREA THEN TURN RIGHT INTO P7 IZIMTOTI THEN FOLLOW THE SAME DIRE I LEFT INTO JOYNER ROAD (PROSPECTO SPECTON ROAD AND LEFT AGAIN INTO ( EN PROCEED STRAIGHT TO THE TAXI RA	ID CONTINUED ALONG R102 R102 PARK RYNE TURN N RIGHT INTO ROAD 8 AND LEFT INTO N2 CTION AS IN ROUTE 1 ON WEST) RIGHT INTO DLD MAIN ROAD THEN
	REVERSE	E ROUTE.		
	THEN RIC	GHT INTO INWABI ROAD AN CTON ROAD AND DRIVE BA	ED ONTO ALEXANDER AVENUE AND LEF ND TURN LEFT INTO OLD MAIN ROAD AND ACK TO THE STARTING POINT USING THE	D THEN RIGHT INTO

		<b>transport</b> Department: Transport Province of KwaZulu-Natal		GAZETTE LGKZNG63-2017- MAR REGION: ALL
1)	Application I	Number: APP0086224	2)	Gazette Number: LGKZNG63-2017-MAR
3)	Applicant: R ID NO. 79080 Association: ASSOCIATIO	45391080 VULAMEHLO TAXI OWNERS	4)	Applicant Address: BOX 413 SCOTTBURGH 4180
5)	Existing Lice ID NO. NOT /	ance Holder: NOT APPLICABLE APPLICABLE	6)	Existing Licence Holder Address: NOT APPLICABLE
7)	Type of appl	ication: NEW OPERATING LICENCE	8)	Operating Licence Number: NOTAVAILABLE
9)	Vehicle Type	: MINIBUS	10)	1 X 13 (SEATED) + 0 (STANDING)
11)	Region: UGL	J-OGWINI		



### transport

Department: Transport **Province of KwaZulu-Natal** 



LGKZNG63-2017-MAR

**REGION: ALL** 

12.1 UMKOMAAS TO DURBAN

FROM THE TAXI RANK IN UMKOMAAS DRIVE ALONG PATTERSON STREET BECOMING HARVEY ROAD TURN LEFT INTO MOODIE STREET THEN CONTINUE AND TURN RIGHT INTO R102 FROM SCOTTBURGH, AND PROCEED STRAIGHT ALONG R102 NORTH PASSING IIFRACOMBE, AND EITHER TURN LEFT INTO P491 WHICH LEADS TO N2 FREEWAY TOWARDS NORTH.

ALTERNATIVELY.

FOR THE PURPOSES OF SETTING DOWN PASSENGERS EN ROUTE CONTINUE ALONG R102. TURN LEFT INTO R603 (KINGSWAY/WINKLESPRUIT) AND RIGHT INTO N2 ON RAMP PROCEED ALONG N2 FREEWAY THEN LEFT INTO SEADOONE ROAD DOONSIDE OFF RAMP AFTER SETTING DOWN PASSENGERS AT A DESIGNATED AREA DRIVE BACK TO N2 FREEWAY NORTHWADS. TURN LEFT INTO ADAMS ROAD OFF RAMP AND LEFT INTO LEWIS DRIVE THEN LEFT AGAIN INTO ADAMS ROAD IN AMANZIMTOTI. TURN RIGHT INTO KINGSWAY R102 AND LEFT INTO ADAMS ROAD AND THEN DRIVE BACK INTO N2 FREEWAY.

ALTERNATIVELY,

TURN LEFT INTO MOSS KOLNIC DRIVE, RIGHT INTO R102 KINGSWAY AND THEN PROCEED ALONG R102 PASSING KINGSWAY HISPITAL. LEFT INTO HEATHER ROAD AND LEFT AGAIN INTO DICKENS ROAD THEN RIGHT INTO N2 FREEWAY NORTHWARDS AND CONTINUED DRIVING ALONG THE FREEWAY. ON ARRIVAL AT PROSPECTON TURN LEFT INTO JOYNER ROAD BECOMING JEFFELS ROAD AND PROCEED ALONG THEN TURN RIGHT INTO WILCOX ROAD M35 AND THEN TURN RIGHT INTO PROSPECTON ROAD THEN LEFT INTO N2 FREEWAY NORTHWARDS AND PROCEED ALONG TOWARDS DURBAN.

ALTERNATIVELY.

TURN LEFT INTO PROSPECTON ROAD AND RIGHT INTO OLD MAIN ROAD AND RIGHT INTO PRINCE MCWAYIZENI DRIVE. TURN RIGHT INTO M30 THEN JOIN R102 SOUTH COAST ROAD TOWARDS MEREBANK THEN DURBAN.

ALTERNATEVELY,

FROM OLD MAIN ROAD IN ISIPINGO AREA TURN RIGHT INTO RANA ROAD THEN THEN LEFT INTO R102 TOWARDS DURBAN. PROCEED ALONG AND JOIN M4 INKOSI ALBERT LUTHULI AND CONTINUE DRIVING ALONG M4, OR TURN LEFT INTO AN OFF RAMP NEAR CLAIRWOOD HORSE RACE COURSE AND PROCEED ALONG HIMALAYAS ROAD THEN TURN RIGHT INTO R102 SOUTH COAST ROAD THEN CARRY ON ALONG R102 SOUTH COAST ROAD.

ALTERNATIVELY,

TURN RIGHT INTO QUALITY STREET IN JACOBS EITHER TURN LEFT INTO M4 INKOSI ALBERT OR PRECEED ALONG QUALITY STREET THEN TURN LEFT INTO BALFOR ROAD BECOMING JACOBS ROAD THEN RIGHT INTO M4 ON RAMP AND DRIVE ALONG TOWARDS DURBAN. ALONG SOUTH COAST ROAD R102 EITHER. (A) TURN LEFT INTO M7 / EDWIN SWALES DRIVE THEN RIGHT INTO R102 UMBILO DIRECTION AND

(A) TORN LEFT INTO M77 EDWIN SWALES DRIVE THEN RIGHT INTO R102 UMBILO DIRECTION AND PROCEED ALONG R102N BECOMING UMBILO ROAD AND FINALLY TURN RIGHT INTO BEREA AND JOIN WEST STREET...

(B) PROCEED AND JOIN WISLEY ROAD TOWARDS MAYDON WARF THEN JOIN MYDON ROAD AND TURN LEFT INTO M11 / MOORE ROAD.

(C)LEFT INTO M7 RIGHT ON M5 TOWARDS UMBILO DIRECTION AGAIN INTO UMBILO ROAD BECOMING THEN DRIVE FORWARD AS STATED IN PARAGRAPH 9A0 ABOVE.

	<b>transport</b> Department:         Transport         Province of KwaZulu-Natal	GAZETTE LGKZNG63-2017- MAR REGION: ALL
12.2	DUDUDU TO DURBAN	
	FROM DUDUDU TAXI RANK PICK-UP PASSENGERS FROM ALL MAIN S UNMARKED ROADS, THEN DRIVE ALONG ROAD NUMBER P77 BECOM P197/3 TURN RIGHT INTO ROAD NUMBER P78 THEN LEFT INTO N2 FF DRIVE ALONG AS STATED IN ROUTE1 ABOVE.	MING P77/ 0 WHICH BECOMES
	ALTERNATIVELY: ALONG P197/3 TURN RIGHT INTO P188 THEN LEFT INTO N2 FREEWA STATED IN ROUTE 1 ABOUVE.	AY NORTH AND PROCEED AS
	REVERSE ROUTE: FROM NUMBER 68A IN DURBAN DRIVE BACKWARDS AS STATED ABO FREEWAY EITHER TURN RIGHT INTO ROAD NUMBER P188 OR TAKE JOIN ROAD NUMBER P78 TOWARDS THE LEFT THEN DRIVE BACK TO SAME FORWARD ROUTE.	AN OFF RAMP AT UMKOMAAS AND
12.3	FROM PICK-UP POINTS IN SETTLEMENTS SUCH AS VISHAVISHA, MO DRIVE ALONG MARKED AND UNMARKED ROADS SUCH AS D965, D97 INTO RAD NUMBER P77 THEN DRIVE ALONG AS STATED IN ROUTE 2 POINT.	70, D1101, ETC PROCEED ALONG
	REVERSE ROUTE : FROM RANK NUMBER 68A IN DURBAN DRIVE BACKWARDS AS STATE ABOVE THEN PROCEED BACK TO THE DIFFERENT PICK-UP POINTS POINTS.	
12.4	FROM PICK-UP POINTS IN MARKED AND UNMARKED ROADS SUCH A ETC. AND PROCEED ALONG ROAD NUMBER P77 AND DRIVE ALONG THE DESTINATION POINTS.	
	REVERSE ROUTE : FROM PICK-UP NUMBER 68A IN DURBAN DRIVE BACKWARDS AS STA ABOVE THEN FOLLOW THE DIRECTION AS GIVEN IN ROUTE 4 BACK	
12.5	TSHEKOMBE DUDUDU TO UMZINTO	
	FROM PICK-UP POINTS IN SETTLEMENTS SUCH AS ESIKEBHENI, QIK THEN TRAVEL ALONG MARKED AND UNMARKED ROADS SUCH AS D ALONG ROAD NUMBER P77 AND PICK-UP PASSENGERS AT EMSAHW ALONG ROAD NUMBER P77/0 AND JOIN ROAD NUMBER P197/3 WHIC TAXI RANK AT THE CORNER PF P197/3 AND P188 THEN SET DOWN P UMZINTO. DRIVE ALONG P197 /3 BECOMING MAIN ROAD IN UMZINTO NUMBER R16 AND DRIVE BACK USING MAIN ROAD AND THEN RIGHT	1109, D1068, D1069, ETC, PROCEED VENI TAXI RANK THEN DRIVE CH LEADS TO AMANDAWE JUCTION PASSENGERS OF DERPARTING TO O AND TURN RIGHT INTO ROAD
	REVERSE ROUTE.	
	FROM UMZINTO TAXI RANK TURN RIGHT INTO MAIN ROAD BECOMIN DRIVE BACKWARDS USING THE SAME FORWARD ROUTE.	IG ROAD NUMBER P197 /3 THEN
12.6	VULINDLELA RURAL AREA TO UMKOMAAS	
	FROM PICK-UP POINTS IN ALL SETTLEMENTS IN VULINDLELA AREA , UNMARKED ROADS SUCH AS D963, D152, D736, ETC THEN PROCEEL AND / OR D1112 TOWARDS DUDUDU PICK-UP PASSENGERS AT TSHI TAXI RANK THEN DRIVE BACKWARDS ALONG THE SAME ROADS. FF RIGHT INTO ROAD NUMBER P197 /3 THEN LEFT INTO ROAD NUMBER THEN RIGHT INTO ROBINSON STREET AND LEFT INTO BISSET STRE PATTERSON STREET AND BISSET STREEET IN UMKOAAS TAXI RANK	D ALONG CROWDER MAIN ROAD ENKOMBE AREA AND EMSAHWENI ROM CROWDER MAIN ROAD TURN RP78 AND PROCEED STRAIGHT ET THEN PARK AT A CORNER OF
	REVERSE ROUTE: FROM UMKOMAAS TAXI RANK JOIN PATTERSON STREET BECOMING PROCEED ALONG JOINING ROAD NUMBER P78 EITHER TURN RIGHT PROCEED ALONG ROAD NUMBER P78 AND TURN RIGHT INTO P197/ ROAD USING THE SAME FORWARD ROUTE IN REVERSE.	INTO CALENDULA AVENUE THEN

	transport         Department:         Transport         Province of KwaZulu-Natal	GAZETTE LGKZNG63-2017- MAR REGION: ALL
12.7	AMANDAWE TO DURBAN	
	FROM AMANDAWE JUCTION TAXI RANK PROCEED ALONG R1 TOWARDS NORTH AND DRIVE ALONG AS STATED ABOVE IN I	
	ALTERNATIVELY: FROM AMANDAWE JUNCTION TAXI RANK PROCEED ALONG F ROAD NUMBER P78 THEN LEFT INTO N2 FREEWAY NORTH AI 1. ALTERNATIVELY:	
	DROM AMANDAWE JUNCTION TAXI RANK PROCEED ALONG F AND AFTER PASSING SAPPI THEN MAGABHENI AND TURN R	
12.8	AMANDAWE TO SCOTTBURGH FROM AMANDAWE JUCTION T TURN RIGHT INTO R102 SCOTTBURGH DIRECTION THEN LEF RANK IN SCOTTBURGH. REVERSE ROUTE:	
	FOR PURPOSE OF SETTING DOWN PASSENGERS WHOSE DE PROCEED ALONG AIRTH STREET TOWARDS SCOTT STREET AIRTH STREET AND DRIVE STRAIGHT THEN TURN LEFT INTO ROUTE IN REVERSE, AS STATED ABOVE IN 12. THE DIRECTIC POINT IN AMANDAWE JUNCTION. TO PARK RYNE, PROCEED INTO PARK RYNE TAXI RANK ON THE LEFT HAND SIDE. AFTE THE ROAD R102 TO THE STARTING POINT.	TRAFFIC CIRCLE THEN DRIVE BACK INTO R102 AND FOLLOW THE SAME FORWARS ON WILL LEAD BACK TO THE STARTING LEFT ALONG R102 AND DRIVE STRAIGHT
12.9	AMAHLONGWA TO SCOTTBURGH	
	FORM PICK-UP POINTS IN AMAHLONGWA RURAL AREA ALON TO THE MAIN ROAD NUMBER P197/3, TURN LEFT INTO ROAD SCOTTBURGH DIRECTION THEN FOLLOW THR ROUTE AS ST/ DESTINATION POINTS REVERSE ROUTE: SAME AS THE REVERSE ROUTE IN 12 ABOVE, THEN ALONG F ALL PICK-UP POINTS USING THE SAME FORWARD ROUTES W	D NUMBER P188 BECOMING R102 ATED IN ROUTE 12 ABOVE TO BOTH ROAD NUMBER P197/ 3 DRIVE BACK TO
12.10	AMANDAWE TO DURBAN	VHICJ WERE USE IN 12 ADOVE.
	FROM AMANDAWE JUCTION TAXI RANK PROCEED ALONG P1 DIRECTION TURN LEFT INTO R102 UMKOMAAS PROCEED ALC DRIVE TO THE DESTINATION POINTS USING THE SAME FORV	ONG R102 PASSING IIFRACOMBE THEN
	ALTERNATIVELY.	
	FROM AMANDAWE JUCTION TAXI RANK PROCEED ALONG P1 INTO N2 FREEWAY NORTH AND DRIVE ALONG AS STATED AE BECOMING MACLEAN STREET THEN TURN RIGHT INTO PATT STREET, TURN LEFT INTO MOODIE STREET THE RIGHT INTO PASSING IIFRACOMBE THEN UMGABABA CONTINUED ALONG ROUTE IN 1 ABOVE.	30VE IN ROUTE 1 CARRY ON WITH P78 ERSON STREET BECOMING HARVEY R102 FROM SCOTTBURGH. AFTER
	REVERSE ROUTE FROM RANK NUMBER 68A IN DURBAN FOLI 1 ABOVE THEN ALONG N2 FREEWAY EITHER TAKE AN OFF R DRIVE BACKWARDS USING THE SAME FORWARD ROUTE IN F TURN LEFT INTO R102 SCOTTBURGH THEN RIGHT INTO P188 POINT.	AMP AT UMKOMAAS AND JOIN P78 THEN REVERSE TO THE STARTING POINT OR
12.11	UMKOMAAS TO UMGABABA.	
	FROM THE TAXI RANK IN UMKOMAAS DRIVE ALONG PATTERS THEN TURN LEFT INTO MOODIE STREET AND RIGHT INTO R1 ALONG PASSING IIFRACOMBE THEN ARRIVE AT UMGABABA.	02 FROM SCOTTBURGH, CONTINUED
	REVERSE ROUTE: FROM A TAXI RANK IN UMGABABA JOIN R102 THEN DRIVE AL	ONG BACK TO THE STARTING POINT.

	transport         Department:         Transport         Province of KwaZulu-Natal	GAZETTE LGKZNG63-2017- MAR REGION: ALL
12.12	FROM ALL PICK-UP POINTS ALONG ALL MARKED AND UNMARKED ROARDS TURN BACK AT AMANDAWE JUCTION CORNER OF P197/ 3 AND P188 THEN P UNTIL ARRIVING AT A DESTINATION POINT. REVERSE ROUTE: FROM THE TAXI RANK IN UMZINTO DRIVE BACKWARDS THEN PROCEED ALC POINTS.	ROCEED ALONG P197/ 3
12.13	FROM ALL PICK-UP POINTS ALONG ALL MARKED AND UNMARKED ROADS PITHEN FOLLOW THE ROUTE TO THE DESTINATION POINTS. REVERSE ROUTE USE THE SAME REVERSE ROUTE THEN PROCEED ALONG TO ALL THE PICK-	
12.14	FROM UMZINTO TAXI RANK TURN RIGHT INTO ROAD NUMBER P197/ 3 PASS AND PROCEED ONTO AMAHLONGWA AREA STILL TRAVELLING ALONG THE 3 INTO ROAD NUMBER P78. CONTINUE ALONG AND PASS CRAIGIEBURN AND UMKOMAAS P78 BECOMES MACLEAN STREET THEN TURN RIGHT INTO ROB LEFT INTO BISSET STREET AND PARK IN THE TAXI RANK AT THE CORNER O AND BISSET STREET. REVERSE ROUTE: FROM THE RANK IN UMKOMAAS PROCEED ALONG PATTERSON STREET BED THEN JOIN ROAD NUMBER P78 AND DRIVE BACKWARDS TO THE STARTING FORWARD ROUTE.	SAME ROAD, TURN RIGHT ON ARRIVAL AT INSON STREET AND THEN IF PATTERSON STREET COMING MACLEAN STREET
12.15	SCOTTBURGH TO ISIPINGO. FROM SCOTTBURGH TAXI RANK PROCEED ALONG AIRTH STREET THEN TU PARK RYNE CONTINUE ALONG PASSING UMKOMAAS THEN IIFRACOMBE AN USING THE SAME FORWARD ROUTE IN 1 OR ALTERNATIVELY, ALONG ON R LEFT INTO R102 SCOTTBURGH BECOMING P188 DRIVE STRAIGHT AND TURI NUMBER P197/ 3 PASSING AMAHLONGWA AREA THEN TURN RIGHT INTO P7 FREEWAY NORTH TOWARDS AMANZIMTOTI THEN FOLLOW THE SAME DIRE ABOVE. ALONG N2 FREEWAY TURN LEFT INTO JOYNER ROAD (PROSPECTO WILCOX ROAD M35 LEFT INTO PROSPECTON ROAD AND LEFT AGAIN INTO C RIGHT INTO ALEXANDER ROAD THEN PROCEED STRAIGHT TO THE TAXI RA SIDE. REVERSE ROUTE.	D CONTINUED ALONG R102 102 PARK RYNE TURN N RIGHT INTO ROAD 8 AND LEFT INTO N2 CTION AS IN ROUTE 1 N WEST) RIGHT INTO DLD MAIN ROAD THEN NK ON THE LEFT HAND
	FROM ISIPINGO TAXI RANK PROCEED ONTO ALEXANDER AVENUE AND LEFT THEN RIGHT INTO INWABI ROAD AND TURN LEFT INTO OLD MAIN ROAD AND PROCPECTON ROAD AND DRIVE BACK TO THE STARTING POINT USING THE IN REVERSE.	THEN RIGHT INTO

	<b>transport</b> Department:         Transport         Province of KwaZulu-Natal		GAZETTE LGKZNG63-2017- MAR REGION: ALL
1)	Application Number: APP0086225	2)	Gazette Number: LGKZNG63-2017-MAR
3)	Applicant: RS NCWANE ID NO. 7908045391080 Association: VULAMEHLO TAXI OWNERS ASSOCIATION	4)	Applicant Address: BOX 413 SCOTTSBURGH 4180
5)	Existing Licence Holder: NOT APPLICABLE ID NO. NOT APPLICABLE	6)	Existing Licence Holder Address: NOT APPLICABLE
7)	Type of application: NEW OPERATING LICENCE	8)	Operating Licence Number: NOTAVAILABLE
9)	Vehicle Type: MINIBUS	10)	1 X 15 (SEATED) + 0 (STANDING)
11)	Region: UGU-OGWINI		



### transport

Department: Transport **Province of KwaZulu-Natal** 



LGKZNG63-2017-MAR REGION: ALL

12.1 UMKOMAAS TO DURBAN

FROM THE TAXI RANK IN UMKOMAAS DRIVE ALONG PATTERSON STREET BECOMING HARVEY ROAD TURN LEFT INTO MOODIE STREET THEN CONTINUE AND TURN RIGHT INTO R102 FROM SCOTTBURGH, AND PROCEED STRAIGHT ALONG R102 NORTH PASSING IIFRACOMBE, AND EITHER TURN LEFT INTO P491 WHICH LEADS TO N2 FREEWAY TOWARDS NORTH.

ALTERNATIVELY.

FOR THE PURPOSES OF SETTING DOWN PASSENGERS EN ROUTE CONTINUE ALONG R102. TURN LEFT INTO R603 (KINGSWAY/WINKLESPRUIT) AND RIGHT INTO N2 ON RAMP PROCEED ALONG N2 FREEWAY THEN LEFT INTO SEADOONE ROAD DOONSIDE OFF RAMP AFTER SETTING DOWN PASSENGERS AT A DESIGNATED AREA DRIVE BACK TO N2 FREEWAY NORTHWADS. TURN LEFT INTO ADAMS ROAD OFF RAMP AND LEFT INTO LEWIS DRIVE THEN LEFT AGAIN INTO ADAMS ROAD IN AMANZIMTOTI. TURN RIGHT INTO KINGSWAY R102 AND LEFT INTO ADAMS ROAD AND THEN DRIVE BACK INTO N2 FREEWAY.

ALTERNATIVELY,

TURN LEFT INTO MOSS KOLNIC DRIVE, RIGHT INTO R102 KINGSWAY AND THEN PROCEED ALONG R102 PASSING KINGSWAY HISPITAL. LEFT INTO HEATHER ROAD AND LEFT AGAIN INTO DICKENS ROAD THEN RIGHT INTO N2 FREEWAY NORTHWARDS AND CONTINUED DRIVING ALONG THE FREEWAY. ON ARRIVAL AT PROSPECTON TURN LEFT INTO JOYNER ROAD BECOMING JEFFELS ROAD AND PROCEED ALONG THEN TURN RIGHT INTO WILCOX ROAD M35 AND THEN TURN RIGHT INTO PROSPECTON ROAD THEN LEFT INTO N2 FREEWAY NORTHWARDS AND PROCEED ALONG TOWARDS DURBAN.

ALTERNATIVELY.

TURN LEFT INTO PROSPECTON ROAD AND RIGHT INTO OLD MAIN ROAD AND RIGHT INTO PRINCE MCWAYIZENI DRIVE. TURN RIGHT INTO M30 THEN JOIN R102 SOUTH COAST ROAD TOWARDS MEREBANK THEN DURBAN.

ALTERNATEVELY,

FROM OLD MAIN ROAD IN ISIPINGO AREA TURN RIGHT INTO RANA ROAD THEN THEN LEFT INTO R102 TOWARDS DURBAN. PROCEED ALONG AND JOIN M4 INKOSI ALBERT LUTHULI AND CONTINUE DRIVING ALONG M4, OR TURN LEFT INTO AN OFF RAMP NEAR CLAIRWOOD HORSE RACE COURSE AND PROCEED ALONG HIMALAYAS ROAD THEN TURN RIGHT INTO R102 SOUTH COAST ROAD THEN CARRY ON ALONG R102 SOUTH COAST ROAD.

ALTERNATIVELY,

TURN RIGHT INTO QUALITY STREET IN JACOBS EITHER TURN LEFT INTO M4 INKOSI ALBERT OR PRECEED ALONG QUALITY STREET THEN TURN LEFT INTO BALFOR ROAD BECOMING JACOBS ROAD THEN RIGHT INTO M4 ON RAMP AND DRIVE ALONG TOWARDS DURBAN. ALONG SOUTH COAST ROAD R102 EITHER. (A) TURN LEFT INTO M7 / EDWIN SWALES DRIVE THEN RIGHT INTO R102 UMBILO DIRECTION AND

(A) TORN LEFT INTO M77 EDWIN SWALES DRIVE THEN RIGHT INTO R102 OMBILO DIRECTION AND PROCEED ALONG R102N BECOMING UMBILO ROAD AND FINALLY TURN RIGHT INTO BEREA AND JOIN WEST STREET...

(B) PROCEED AND JOIN WISLEY ROAD TOWARDS MAYDON WARF THEN JOIN MYDON ROAD AND TURN LEFT INTO M11 / MOORE ROAD.

(C)LEFT INTO M7 RIGHT ON M5 TOWARDS UMBILO DIRECTION AGAIN INTO UMBILO ROAD BECOMING THEN DRIVE FORWARD AS STATED IN PARAGRAPH 9A0 ABOVE.

	transport         Department:         Transport         Province of KwaZulu-Natal	GAZETTE LGKZNG63-2017- MAR REGION: ALL
12.2	DUDUDU TO DURBAN	
	FROM DUDUDU TAXI RANK PICK-UP PASSENGERS FROM ALL MAIN SUCI UNMARKED ROADS, THEN DRIVE ALONG ROAD NUMBER P77 BECOMING P197/3 TURN RIGHT INTO ROAD NUMBER P78 THEN LEFT INTO N2 FREE DRIVE ALONG AS STATED IN ROUTE1 ABOVE.	G P77/ 0 WHICH BECOMES
	ALTERNATIVELY: ALONG P197/3 TURN RIGHT INTO P188 THEN LEFT INTO N2 FREEWAY N STATED IN ROUTE 1 ABOUVE.	ORTH AND PROCEED AS
	REVERSE ROUTE: FROM NUMBER 68A IN DURBAN DRIVE BACKWARDS AS STATED ABOVE FREEWAY EITHER TURN RIGHT INTO ROAD NUMBER P188 OR TAKE AN O JOIN ROAD NUMBER P78 TOWARDS THE LEFT THEN DRIVE BACK TO THE SAME FORWARD ROUTE.	OFF RAMP AT UMKOMAAS AND
12.3	FROM PICK-UP POINTS IN SETTLEMENTS SUCH AS VISHAVISHA, MOSHA DRIVE ALONG MARKED AND UNMARKED ROADS SUCH AS D965, D970, D INTO RAD NUMBER P77 THEN DRIVE ALONG AS STATED IN ROUTE 2 ABO POINT.	1101, ETC PROCEED ALONG
	REVERSE ROUTE : FROM RANK NUMBER 68A IN DURBAN DRIVE BACKWARDS AS STATED IN ABOVE THEN PROCEED BACK TO THE DIFFERENT PICK-UP POINTS MEN POINTS.	ITIONED TO THE DESTINATION
12.4	FROM PICK-UP POINTS IN MARKED AND UNMARKED ROADS SUCH AS DEETC. AND PROCEED ALONG ROAD NUMBER P77 AND DRIVE ALONG AS STHE DESTINATION POINTS.	
	REVERSE ROUTE : FROM PICK-UP NUMBER 68A IN DURBAN DRIVE BACKWARDS AS STATED ABOVE THEN FOLLOW THE DIRECTION AS GIVEN IN ROUTE 4 BACK TO A	
12.5	TSHEKOMBE DUDUDU TO UMZINTO	
	FROM PICK-UP POINTS IN SETTLEMENTS SUCH AS ESIKEBHENI, QIKO, L THEN TRAVEL ALONG MARKED AND UNMARKED ROADS SUCH AS D1109 ALONG ROAD NUMBER P77 AND PICK-UP PASSENGERS AT EMSAHWENI ALONG ROAD NUMBER P77/0 AND JOIN ROAD NUMBER P197/3 WHICH LE TAXI RANK AT THE CORNER PF P197/3 AND P188 THEN SET DOWN PASS UMZINTO. DRIVE ALONG P197 /3 BECOMING MAIN ROAD IN UMZINTO AN NUMBER R16 AND DRIVE BACK USING MAIN ROAD AND THEN RIGHT INT	D, D1068, D1069, ETC, PROCEED TAXI RANK THEN DRIVE EADS TO AMANDAWE JUCTION SENGERS OF DERPARTING TO ND TURN RIGHT INTO ROAD
	REVERSE ROUTE.	OAD NUMBER P197 /3 THEN
10.0	DRIVE BACKWARDS USING THE SAME FORWARD ROUTE.	
12.6	VULINDLELA RURAL AREA TO UMKOMAAS	
	FROM PICK-UP POINTS IN ALL SETTLEMENTS IN VULINDLELA AREA AND UNMARKED ROADS SUCH AS D963, D152, D736, ETC THEN PROCEED AL AND / OR D1112 TOWARDS DUDUDU PICK-UP PASSENGERS AT TSHENKI TAXI RANK THEN DRIVE BACKWARDS ALONG THE SAME ROADS. FROM RIGHT INTO ROAD NUMBER P197 /3 THEN LEFT INTO ROAD NUMBERP78 THEN RIGHT INTO ROBINSON STREET AND LEFT INTO BISSET STREET T PATTERSON STREET AND BISSET STREEET IN UMKOAAS TAXI RANK.	ONG CROWDER MAIN ROAD OMBE AREA AND EMSAHWENI CROWDER MAIN ROAD TURN AND PROCEED STRAIGHT
	REVERSE ROUTE: FROM UMKOMAAS TAXI RANK JOIN PATTERSON STREET BECOMING MA PROCEED ALONG JOINING ROAD NUMBER P78 EITHER TURN RIGHT INT PROCEED ALONG ROAD NUMBER P78 AND TURN RIGHT INTO P197/ 3 TH ROAD USING THE SAME FORWARD ROUTE IN REVERSE.	O CALENDULA AVENUE THEN

		<b>transport</b> Department: Transport <b>Province of KwaZulu-Natal</b>		GAZETTE LGKZNG63-2017- MAR REGION: ALL
12.7	AMANDA	WE TO DURBAN		
	-	IANDAWE JUCTION TAXI RANK PR S NORTH AND DRIVE ALONG AS S		LEFT INTO N2 FREEWAY
	-	NTIVELY: MANDAWE JUNCTION TAXI RANK P IMBER P78 THEN LEFT INTO N2 FR		
	-	\TIVELY: //ANDAWE JUNCTION TAXI RANK P ER PASSING SAPPI THEN MAGABH		
12.8	TURN RIC RANK IN REVERSE FOR PUR PROCEE	WE TO SCOTTBURGH FROM AMAN GHT INTO R102 SCOTTBURGH DIRI SCOTTBURGH. E ROUTE: POSE OF SETTING DOWN PASSEN D ALONG AIRTH STREET TOWARD DEFET AND REMOVE STREET TOWARD	ECTION THEN LEFT AIRTH STREE IGERS WHOSE DESTINATION POI S SCOTT STREET TRAFFIC CIRCL	T THEN PARK IN THE TAXI INTS IS PARK RYNE, LE THEN DRIVE BACK INTO
	ROUTE IN POINT IN INTO PAF	REET AND DRIVE STRAIGHT THEN N REVERSE, AS STATED ABOVE IN AMANDAWE JUNCTION. TO PARK RK RYNE TAXI RANK ON THE LEFT D R102 TO THE STARTING POINT.	12. THE DIRECTION WILL LEAD B RYNE, PROCEED LEFT ALONG R <sup>2</sup>	ACK TO THE STARTING 102 AND DRIVE STRAIGHT
12.9	AMAHLO	NGWA TO SCOTTBURGH		
	TO THE N SCOTTBU DESTINA REVERSE	CK-UP POINTS IN AMAHLONGWA R MAIN ROAD NUMBER P197/3, TURI JRGH DIRECTION THEN FOLLOW T TION POINTS E ROUTE: THE REVERSE ROUTE IN 12 ABO\	N LEFT INTO ROAD NUMBER P188 HR ROUTE AS STATED IN ROUTE	BECOMING R102 12 ABOVE TO BOTH
12.40	ALL PICK	-UP POINTS USING THE SAME FOR		
12.10	FROM AN DIRECTIO	WE TO DURBAN IANDAWE JUCTION TAXI RANK PR DN TURN LEFT INTO R102 UMKOM/ D THE DESTINATION POINTS USING	AS PROCEED ALONG R102 PASS	SING IIFRACOMBE THEN
	ALTERNA	TIVELY.		
	INTO N2 I BECOMIN STREET, PASSING	IANDAWE JUCTION TAXI RANK PR FREEWAY NORTH AND DRIVE ALO IG MACLEAN STREET THEN TURN TURN LEFT INTO MOODIE STREET IIFRACOMBE THEN UMGABABA C N 1 ABOVE.	NG AS STATED ABOVE IN ROUTE RIGHT INTO PATTERSON STREE THE RIGHT INTO R102 FROM SC	1 CARRY ON WITH P78 T BECOMING HARVEY OTTBURGH. AFTER
	REVERSE 1 ABOVE DRIVE BA	ROUTE FROM RANK NUMBER 68, THEN ALONG N2 FREEWAY EITHE ACKWARDS USING THE SAME FOR FT INTO R102 SCOTTBURGH THEN	R TAKE AN OFF RAMP AT UMKON WARD ROUTE IN REVERSE TO TH	AAS AND JOIN P78 THEN E STARTING POINT OR
12.11	UMKOMA	AS TO UMGABABA.		
	THEN TU	IE TAXI RANK IN UMKOMAAS DRIVI RN LEFT INTO MOODIE STREET AN ASSING IIFRACOMBE THEN ARRIV	ID RIGHT INTO R102 FROM SCOT	
	-	E ROUTE: TAXI RANK IN UMGABABA JOIN R10	2 THEN DRIVE ALONG BACK TO	THE STARTING POINT.

	transport         Department:         Transport         Province of KwaZulu-Natal	GAZETTE LGKZNG63-2017- MAR REGION: ALL
12.12	FROM ALL PICK-UP POINTS ALONG ALL MARKED AND UNMARKED ROARI TURN BACK AT AMANDAWE JUCTION CORNER OF P197/ 3 AND P188 THE UNTIL ARRIVING AT A DESTINATION POINT.	
	REVERSE ROUTE: FROM THE TAXI RANK IN UMZINTO DRIVE BACKWARDS THEN PROCEED POINTS.	ALONG TO ALL THE PICK-UP
12.13	FROM ALL PICK-UP POINTS ALONG ALL MARKED AND UNMARKED ROADS THEN FOLLOW THE ROUTE TO THE DESTINATION POINTS. REVERSE ROUTE	S PROCEED ALONG P197/ 3
	USE THE SAME REVERSE ROUTE THEN PROCEED ALONG TO ALL THE PI	ICK-UP POINTS.
12.14	FROM UMZINTO TAXI RANK TURN RIGHT INTO ROAD NUMBER P197/ 3 PA AND PROCEED ONTO AMAHLONGWA AREA STILL TRAVELLING ALONG TH INTO ROAD NUMBER P78. CONTINUE ALONG AND PASS CRAIGIEBURN AI UMKOMAAS P78 BECOMES MACLEAN STREET THEN TURN RIGHT INTO R LEFT INTO BISSET STREET AND PARK IN THE TAXI RANK AT THE CORNE AND BISSET STREET. REVERSE ROUTE: FROM THE RANK IN UMKOMAAS PROCEED ALONG PATTERSON STREET	HE SAME ROAD, TURN RIGHT ND ON ARRIVAL AT ROBINSON STREET AND THEN R OF PATTERSON STREET BECOMING MACLEAN STREET
	THEN JOIN ROAD NUMBER P78 AND DRIVE BACKWARDS TO THE STARTIN FORWARD ROUTE.	NG POINT USING THE SAME
12.15	SCOTTBURGH TO ISIPINGO.	
	FROM SCOTTBURGH TAXI RANK PROCEED ALONG AIRTH STREET THEN PARK RYNE CONTINUE ALONG PASSING UMKOMAAS THEN IIFRACOMBE USING THE SAME FORWARD ROUTE IN 1 OR ALTERNATIVELY, ALONG O LEFT INTO R102 SCOTTBURGH BECOMING P188 DRIVE STRAIGHT AND T NUMBER P197/ 3 PASSING AMAHLONGWA AREA THEN TURN RIGHT INTO FREEWAY NORTH TOWARDS AMANZIMTOTI THEN FOLLOW THE SAME DI ABOVE. ALONG N2 FREEWAY TURN LEFT INTO JOYNER ROAD (PROSPEC WILCOX ROAD M35 LEFT INTO PROSPECTON ROAD AND LEFT AGAIN INT RIGHT INTO ALEXANDER ROAD THEN PROCEED STRAIGHT TO THE TAXI SIDE.	AND CONTINUED ALONG R102 N R102 PARK RYNE TURN URN RIGHT INTO ROAD P78 AND LEFT INTO N2 IRECTION AS IN ROUTE 1 CTON WEST) RIGHT INTO TO OLD MAIN ROAD THEN
	REVERSE ROUTE.	
	FROM ISIPINGO TAXI RANK PROCEED ONTO ALEXANDER AVENUE AND L THEN RIGHT INTO INWABI ROAD AND TURN LEFT INTO OLD MAIN ROAD A PROCPECTON ROAD AND DRIVE BACK TO THE STARTING POINT USING IN REVERSE.	AND THEN RIGHT INTO

		<b>transport</b> Department: Transport Province of KwaZulu-Natal		GAZETTE LGKZNG63-2017- MAR REGION: ALL
1)	Application I	Number: APP0086226	2)	Gazette Number: LGKZNG63-2017-MAR
3)	Applicant: R ID NO. 79080 Association: ASSOCIATIO	45391080 VULAMEHLO TAXI OWNERS	4)	Applicant Address: PO BOX 413 SCOTTBURGH 4180
5)	Existing Lice ID NO. NOT	ence Holder: NOT APPLICABLE APPLICABLE	6)	Existing Licence Holder Address: NOT APPLICABLE
7)	Type of appl	ication: NEW OPERATING LICENCE	8)	Operating Licence Number: NOTAVAILABLE
9)	Vehicle Type	: MINIBUS	10)	1 X 15 (SEATED) + 0 (STANDING)
11)	Region: UGL	J-OGWINI		



### transport

Department: Transport **Province of KwaZulu-Natal**  GAZETTE

LGKZNG63-2017-MAR

REGION: ALL

12.1 UMKOMAAS TO DURBAN

FROM THE TAXI RANK IN UMKOMAAS DRIVE ALONG PATTERSON STREET BECOMING HARVEY ROAD TURN LEFT INTO MOODIE STREET THEN CONTINUE AND TURN RIGHT INTO R102 FROM SCOTTBURGH, AND PROCEED STRAIGHT ALONG R102 NORTH PASSING IIFRACOMBE, AND EITHER TURN LEFT INTO P491 WHICH LEADS TO N2 FREEWAY TOWARDS NORTH.

ALTERNATIVELY.

FOR THE PURPOSES OF SETTING DOWN PASSENGERS EN ROUTE CONTINUE ALONG R102. TURN LEFT INTO R603 (KINGSWAY/WINKLESPRUIT) AND RIGHT INTO N2 ON RAMP PROCEED ALONG N2 FREEWAY THEN LEFT INTO SEADOONE ROAD DOONSIDE OFF RAMP AFTER SETTING DOWN PASSENGERS AT A DESIGNATED AREA DRIVE BACK TO N2 FREEWAY NORTHWADS. TURN LEFT INTO ADAMS ROAD OFF RAMP AND LEFT INTO LEWIS DRIVE THEN LEFT AGAIN INTO ADAMS ROAD IN AMANZIMTOTI. TURN RIGHT INTO KINGSWAY R102 AND LEFT INTO ADAMS ROAD AND THEN DRIVE BACK INTO N2 FREEWAY.

ALTERNATIVELY,

TURN LEFT INTO MOSS KOLNIC DRIVE, RIGHT INTO R102 KINGSWAY AND THEN PROCEED ALONG R102 PASSING KINGSWAY HISPITAL. LEFT INTO HEATHER ROAD AND LEFT AGAIN INTO DICKENS ROAD THEN RIGHT INTO N2 FREEWAY NORTHWARDS AND CONTINUED DRIVING ALONG THE FREEWAY. ON ARRIVAL AT PROSPECTON TURN LEFT INTO JOYNER ROAD BECOMING JEFFELS ROAD AND PROCEED ALONG THEN TURN RIGHT INTO WILCOX ROAD M35 AND THEN TURN RIGHT INTO PROSPECTON ROAD THEN LEFT INTO N2 FREEWAY NORTHWARDS AND PROCEED ALONG TOWARDS DURBAN.

ALTERNATIVELY.

TURN LEFT INTO PROSPECTON ROAD AND RIGHT INTO OLD MAIN ROAD AND RIGHT INTO PRINCE MCWAYIZENI DRIVE. TURN RIGHT INTO M30 THEN JOIN R102 SOUTH COAST ROAD TOWARDS MEREBANK THEN DURBAN.

ALTERNATEVELY,

FROM OLD MAIN ROAD IN ISIPINGO AREA TURN RIGHT INTO RANA ROAD THEN THEN LEFT INTO R102 TOWARDS DURBAN. PROCEED ALONG AND JOIN M4 INKOSI ALBERT LUTHULI AND CONTINUE DRIVING ALONG M4, OR TURN LEFT INTO AN OFF RAMP NEAR CLAIRWOOD HORSE RACE COURSE AND PROCEED ALONG HIMALAYAS ROAD THEN TURN RIGHT INTO R102 SOUTH COAST ROAD THEN CARRY ON ALONG R102 SOUTH COAST ROAD.

ALTERNATIVELY,

TURN RIGHT INTO QUALITY STREET IN JACOBS EITHER TURN LEFT INTO M4 INKOSI ALBERT OR PRECEED ALONG QUALITY STREET THEN TURN LEFT INTO BALFOR ROAD BECOMING JACOBS ROAD THEN RIGHT INTO M4 ON RAMP AND DRIVE ALONG TOWARDS DURBAN. ALONG SOUTH COAST ROAD R102 EITHER. (A) TURN LEFT INTO M7 / EDWIN SWALES DRIVE THEN RIGHT INTO R102 UMBILO DIRECTION AND

(A) TORN LEFT INTO M77 EDWIN SWALES DRIVE THEN RIGHT INTO R102 UMBILO DIRECTION AND PROCEED ALONG R102N BECOMING UMBILO ROAD AND FINALLY TURN RIGHT INTO BEREA AND JOIN WEST STREET...

(B) PROCEED AND JOIN WISLEY ROAD TOWARDS MAYDON WARF THEN JOIN MYDON ROAD AND TURN LEFT INTO M11 / MOORE ROAD.

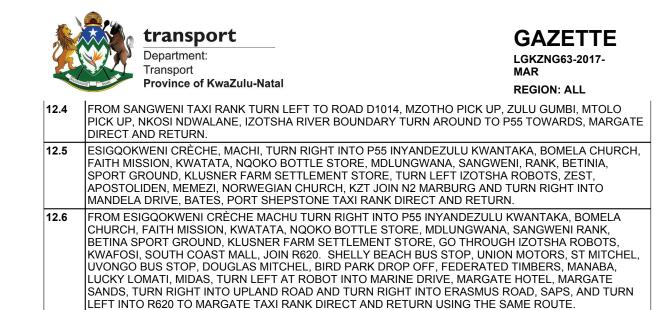
(C)LEFT INTO M7 RIGHT ON M5 TOWARDS UMBILO DIRECTION AGAIN INTO UMBILO ROAD BECOMING THEN DRIVE FORWARD AS STATED IN PARAGRAPH 9A0 ABOVE.

	transport Department: Transport	GAZETTE LGKZNG63-2017- MAR
	Province of KwaZulu-Natal	REGION: ALL
12.2	DUDUDU TO DURBAN	
	FROM DUDUDU TAXI RANK PICK-UP PASSENGERS FROM ALL MAIN UNMARKED ROADS, THEN DRIVE ALONG ROAD NUMBER P77 BECO P197/3 TURN RIGHT INTO ROAD NUMBER P78 THEN LEFT INTO N2 F DRIVE ALONG AS STATED IN ROUTE1 ABOVE.	MING P77/ 0 WHICH BECOMES
	ALTERNATIVELY: ALONG P197/3 TURN RIGHT INTO P188 THEN LEFT INTO N2 FREEW/ STATED IN ROUTE 1 ABOUVE.	AY NORTH AND PROCEED AS
	REVERSE ROUTE: FROM NUMBER 68A IN DURBAN DRIVE BACKWARDS AS STATED AB FREEWAY EITHER TURN RIGHT INTO ROAD NUMBER P188 OR TAKE JOIN ROAD NUMBER P78 TOWARDS THE LEFT THEN DRIVE BACK TO SAME FORWARD ROUTE.	AN OFF RAMP AT UMKOMAAS AND
12.3	FROM PICK-UP POINTS IN SETTLEMENTS SUCH AS VISHAVISHA, MC DRIVE ALONG MARKED AND UNMARKED ROADS SUCH AS D965, D9 INTO RAD NUMBER P77 THEN DRIVE ALONG AS STATED IN ROUTE 2 POINT.	70, D1101, ETC PROCEED ALONG
	REVERSE ROUTE : FROM RANK NUMBER 68A IN DURBAN DRIVE BACKWARDS AS STAT ABOVE THEN PROCEED BACK TO THE DIFFERENT PICK-UP POINTS POINTS.	
12.4	FROM PICK-UP POINTS IN MARKED AND UNMARKED ROADS SUCH A ETC. AND PROCEED ALONG ROAD NUMBER P77 AND DRIVE ALONG THE DESTINATION POINTS.	
	REVERSE ROUTE : FROM PICK-UP NUMBER 68A IN DURBAN DRIVE BACKWARDS AS ST ABOVE THEN FOLLOW THE DIRECTION AS GIVEN IN ROUTE 4 BACK	
12.5	TSHEKOMBE DUDUDU TO UMZINTO	
	FROM PICK-UP POINTS IN SETTLEMENTS SUCH AS ESIKEBHENI, QIF THEN TRAVEL ALONG MARKED AND UNMARKED ROADS SUCH AS D ALONG ROAD NUMBER P77 AND PICK-UP PASSENGERS AT EMSAHW ALONG ROAD NUMBER P77/0 AND JOIN ROAD NUMBER P197/3 WHIC TAXI RANK AT THE CORNER PF P197/3 AND P188 THEN SET DOWN F UMZINTO. DRIVE ALONG P197 /3 BECOMING MAIN ROAD IN UMZINT NUMBER R16 AND DRIVE BACK USING MAIN ROAD AND THEN RIGHT	01109, D1068, D1069, ETC, PROCEED WENI TAXI RANK THEN DRIVE CH LEADS TO AMANDAWE JUCTION PASSENGERS OF DERPARTING TO O AND TURN RIGHT INTO ROAD
	REVERSE ROUTE.	
	FROM UMZINTO TAXI RANK TURN RIGHT INTO MAIN ROAD BECOMIN DRIVE BACKWARDS USING THE SAME FORWARD ROUTE.	NG ROAD NUMBER P197 /3 THEN
12.6	VULINDLELA RURAL AREA TO UMKOMAAS	
	FROM PICK-UP POINTS IN ALL SETTLEMENTS IN VULINDLELA AREA UNMARKED ROADS SUCH AS D963, D152, D736, ETC THEN PROCEE AND / OR D1112 TOWARDS DUDUDU PICK-UP PASSENGERS AT TSH TAXI RANK THEN DRIVE BACKWARDS ALONG THE SAME ROADS. FI RIGHT INTO ROAD NUMBER P197 /3 THEN LEFT INTO ROAD NUMBER THEN RIGHT INTO ROBINSON STREET AND LEFT INTO BISSET STREE PATTERSON STREET AND BISSET STREEET IN UMKOAAS TAXI RANK	D ALONG CROWDER MAIN ROAD ENKOMBE AREA AND EMSAHWENI ROM CROWDER MAIN ROAD TURN RP78 AND PROCEED STRAIGHT EET THEN PARK AT A CORNER OF
	REVERSE ROUTE: FROM UMKOMAAS TAXI RANK JOIN PATTERSON STREET BECOMING PROCEED ALONG JOINING ROAD NUMBER P78 EITHER TURN RIGHT PROCEED ALONG ROAD NUMBER P78 AND TURN RIGHT INTO P197/ ROAD USING THE SAME FORWARD ROUTE IN REVERSE.	INTO CALENDULA AVENUE THEN

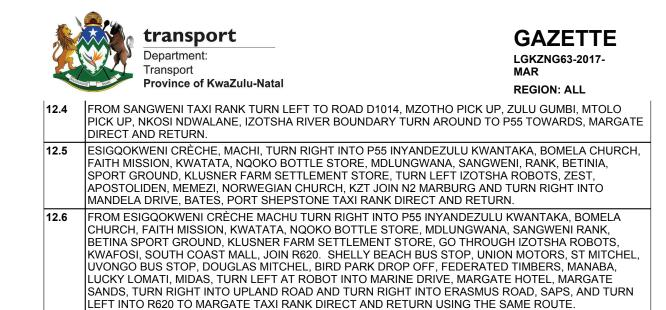
	<b>transport</b> Department:         Transport         Province of KwaZulu-Natal	GAZETTE LGKZNG63-2017- MAR REGION: ALL
12.7	AMANDAWE TO DURBAN	
	TOWARDS NORTH AND DRIVE ALONG AS STATED ABOVE IN RO	
	ALTERNATIVELY: FROM AMANDAWE JUNCTION TAXI RANK PROCEED ALONG RC ROAD NUMBER P78 THEN LEFT INTO N2 FREEWAY NORTH AND 1.	
	ALTERNATIVELY: DROM AMANDAWE JUNCTION TAXI RANK PROCEED ALONG RC AND AFTER PASSING SAPPI THEN MAGABHENI AND TURN RIGI	
12.8	AMANDAWE TO SCOTTBURGH FROM AMANDAWE JUCTION TA TURN RIGHT INTO R102 SCOTTBURGH DIRECTION THEN LEFT RANK IN SCOTTBURGH. IREVERSE ROUTE:	
	FOR PURPOSE OF SETTING DOWN PASSENGERS WHOSE DES PROCEED ALONG AIRTH STREET TOWARDS SCOTT STREET TI AIRTH STREET AND DRIVE STRAIGHT THEN TURN LEFT INTO R ROUTE IN REVERSE, AS STATED ABOVE IN 12. THE DIRECTION POINT IN AMANDAWE JUNCTION. TO PARK RYNE, PROCEED LE INTO PARK RYNE TAXI RANK ON THE LEFT HAND SIDE. AFTER THE ROAD R102 TO THE STARTING POINT.	RAFFIC CIRCLE THEN DRIVE BACK INTO 102 AND FOLLOW THE SAME FORWARS WILL LEAD BACK TO THE STARTING FT ALONG R102 AND DRIVE STRAIGHT
12.9	AMAHLONGWA TO SCOTTBURGH	
	FORM PICK-UP POINTS IN AMAHLONGWA RURAL AREA ALONG TO THE MAIN ROAD NUMBER P197/3, TURN LEFT INTO ROAD I SCOTTBURGH DIRECTION THEN FOLLOW THR ROUTE AS STAT DESTINATION POINTS REVERSE ROUTE: SAME AS THE REVERSE ROUTE IN 12 ABOVE, THEN ALONG RC ALL PICK-UP POINTS USING THE SAME FORWARD ROUTES WH	NUMBER P188 BECOMING R102 TED IN ROUTE 12 ABOVE TO BOTH DAD NUMBER P197/ 3 DRIVE BACK TO
12.10	AMANDAWE TO DURBAN	
	FROM AMANDAWE JUCTION TAXI RANK PROCEED ALONG P188 DIRECTION TURN LEFT INTO R102 UMKOMAAS PROCEED ALON DRIVE TO THE DESTINATION POINTS USING THE SAME FORWA	IG R102 PASSING IIFRACOMBE THEN
	ALTERNATIVELY.	
	FROM AMANDAWE JUCTION TAXI RANK PROCEED ALONG P197 INTO N2 FREEWAY NORTH AND DRIVE ALONG AS STATED ABC BECOMING MACLEAN STREET THEN TURN RIGHT INTO PATTER STREET, TURN LEFT INTO MOODIE STREET THE RIGHT INTO R PASSING IIFRACOMBE THEN UMGABABA CONTINUED ALONG A ROUTE IN 1 ABOVE.	IVE IN ROUTE 1 CARRY ON WITH P78 RSON STREET BECOMING HARVEY 102 FROM SCOTTBURGH. AFTER
	REVERSE ROUTE FROM RANK NUMBER 68A IN DURBAN FOLLO 1 ABOVE THEN ALONG N2 FREEWAY EITHER TAKE AN OFF RAN DRIVE BACKWARDS USING THE SAME FORWARD ROUTE IN RE TURN LEFT INTO R102 SCOTTBURGH THEN RIGHT INTO P188 A POINT.	MP AT UMKOMAAS AND JOIN P78 THEN
12.11	UMKOMAAS TO UMGABABA.	
	FROM THE TAXI RANK IN UMKOMAAS DRIVE ALONG PATTERSO THEN TURN LEFT INTO MOODIE STREET AND RIGHT INTO R102 ALONG PASSING IIFRACOMBE THEN ARRIVE AT UMGABABA.	
	REVERSE ROUTE: FROM A TAXI RANK IN UMGABABA JOIN R102 THEN DRIVE ALO	NG BACK TO THE STARTING POINT.

	transport         Department:         Transport         Province of KwaZulu-Natal	GAZETTE LGKZNG63-2017- MAR REGION: ALL
12.12	FROM ALL PICK-UP POINTS ALONG ALL MARKED AND UNMARKED ROARDS I TURN BACK AT AMANDAWE JUCTION CORNER OF P197/ 3 AND P188 THEN P UNTIL ARRIVING AT A DESTINATION POINT. REVERSE ROUTE: FROM THE TAXI RANK IN UMZINTO DRIVE BACKWARDS THEN PROCEED ALC POINTS.	ROCEED ALONG P197/ 3
12.13	FROM ALL PICK-UP POINTS ALONG ALL MARKED AND UNMARKED ROADS PI THEN FOLLOW THE ROUTE TO THE DESTINATION POINTS. REVERSE ROUTE USE THE SAME REVERSE ROUTE THEN PROCEED ALONG TO ALL THE PICK-	
12.14	FROM UMZINTO TAXI RANK TURN RIGHT INTO ROAD NUMBER P197/ 3 PASS AND PROCEED ONTO AMAHLONGWA AREA STILL TRAVELLING ALONG THE 3 INTO ROAD NUMBER P78. CONTINUE ALONG AND PASS CRAIGIEBURN AND UMKOMAAS P78 BECOMES MACLEAN STREET THEN TURN RIGHT INTO ROB LEFT INTO BISSET STREET AND PARK IN THE TAXI RANK AT THE CORNER O AND BISSET STREET. REVERSE ROUTE: FROM THE RANK IN UMKOMAAS PROCEED ALONG PATTERSON STREET BEG THEN JOIN ROAD NUMBER P78 AND DRIVE BACKWARDS TO THE STARTING FORWARD ROUTE.	SAME ROAD, TURN RIGHT ON ARRIVAL AT INSON STREET AND THEN OF PATTERSON STREET COMING MACLEAN STREET
12.15	SCOTTBURGH TO ISIPINGO. FROM SCOTTBURGH TAXI RANK PROCEED ALONG AIRTH STREET THEN TUI PARK RYNE CONTINUE ALONG PASSING UMKOMAAS THEN IIFRACOMBE AN USING THE SAME FORWARD ROUTE IN 1 OR ALTERNATIVELY, ALONG ON R LEFT INTO R102 SCOTTBURGH BECOMING P188 DRIVE STRAIGHT AND TURN NUMBER P197/ 3 PASSING AMAHLONGWA AREA THEN TURN RIGHT INTO P7 FREEWAY NORTH TOWARDS AMANZIMTOTI THEN FOLLOW THE SAME DIREC ABOVE. ALONG N2 FREEWAY TURN LEFT INTO JOYNER ROAD (PROSPECTO WILCOX ROAD M35 LEFT INTO PROSPECTON ROAD AND LEFT AGAIN INTO C RIGHT INTO ALEXANDER ROAD THEN PROCEED STRAIGHT TO THE TAXI RAI SIDE. REVERSE ROUTE. FROM ISIPINGO TAXI RANK PROCEED ONTO ALEXANDER AVENUE AND LEFT THEN RIGHT INTO INWABI ROAD AND TURN LEFT INTO OLD MAIN ROAD AND	D CONTINUED ALONG R102 102 PARK RYNE TURN N RIGHT INTO ROAD 8 AND LEFT INTO N2 CTION AS IN ROUTE 1 N WEST) RIGHT INTO DLD MAIN ROAD THEN NK ON THE LEFT HAND
12.16	PROCPECTON ROAD AND DRIVE BACK TO THE STARTING POINT USING THE IN REVERSE. FROM VULAMEHLO TAXI RANK TO POINT WITHIN THE KZN ONLY. NO PICKIN	SAME FORWARD ROUTE
	OF PASSENGERS EN ROUTE.	

		transport         Department:         Transport         Province of KwaZulu-Natal			GAZETTE LGKZNG63-2017- MAR REGION: ALL
1)	Application	Number: APP0086231	2)	Gazette Number: LGK	ZNG63-2017-MAR
3)	ID NO. 4503	MM LUBANYANA 3115347089 n: NYANDEZULU TAXI ASSOCIATION	4)	Applicant Address: PO BOX 40887 PORT SHEPSTONE 4240	
5)		<b>:ence Holder:</b> NOT APPLICABLE APPLICABLE	6)	Existing Licence Hold NOT APPLICABLE	der Address:
7)	Type of app	blication: NEW OPERATING LICENCE	8)	Operating Licence Nu	Imber: NOTAVAILABLE
9)	Vehicle Typ	e: MINIBUS	10)	1 X 15 (SEATED) + 0 (	(STANDING)
11)	Region: UG	SU-OGWINI			
12.1	GUGULE	ETHU TO PORTSHEPSTONE.			
	FARM. I BOTTLE SETTLE CHURCH	JLETHU D916, OKHALWENI, MADLALA, RAILY NYANDEZULU RANK, KWANTAKA, BOMELA STORE, MDLUNGWANA, SANGWENI RANK, MENT STORE, TURN LEFT IZOTSHA ROBOT H, KZT, JOIN N2 MARBURG AND TURN RIGH TURN LEFT ROBOTS AND RIGHT INTO POR	CHUR BETE S, ZES T MAN	CH, FAITH CHURCH, K NIA, SPORT GROUND, ST, APOSTODEN, MEM IDELA DRIVE GATES, F	WATATA, NQOKO FLUSNER FARM EZI, NORWEGIAN PORT NATAL, TAJ
	(THESE	ARE PICKING AND DROPPINGS).			
	ALTERN	IATIVE 1.			
	TURN LE MCHUN PICKUP	ETHU D916 OKHALWENI, MADLALA, RAILWA EFT AT PLANGWENI, MATHANGE, MADLALA U STORE, MBUMBAZI, TURN OFF NORTON F S AND DROPS ON PARAGRAPH 01 TURN LE ONE TAXI RANK DIRECT AND RETURN.	, Man Farm,	SFIELD FARM, LAYNET NYANDEZULU TAXI RA	TE ROAD, D178 ANK, PROCEED WITH
	ALTERN	ATIVE 2.			
	MAFU, N MADWA	ETHU D916 OKHALWENI SPORT GROUNDS, NO1. THINGWANA BRIDGE, MADWALENI, MZ LENI, KWAMAFU NO.2, RAILWAY TRACKING RAPH 02.	INDLE	, KWA MAFU, NO. 1 TH	IINGWANA BRIDGE,
	ALTERN	ATIVE 3.			
	KWANT/ ROBOTS OSLO BI MCARTH	ETHU D916 OKHALWENI, MADLALA, NSANG\ AKA, BOMELA, KWATATA, ASSEMBLIES OF S P55, FOSI, TURN LEFT MYOLA, DRIVE INN, EACH 01, OLSO BEACH 02, DAWN VIEW, SH HUR STREET REYNOLD STREET, DENNIS SH SON MANDELA DRIVE INTO RIDER STREET I N.	god, MC D IP WR HEPS1	SANGWENI, BUYANI, C ONALD FARM, NASH G ECK, HOSPITAL, CORN ONE STREET, QUARR	CROSS IZOTSHA GARAGE, BOBOYI RIVER, NER STREET, NY ROAD CROSS ROBOT
12.2	MAPHUI BHULUN PROCEE PROCEE	ZULU TAXI RANK, MBUTHWENI, SHABENI, T MULO, NKOMO, DLANGENI ESIKHALENI, NDI IGA, THAFENI KWAHLONGWA, BHEQU, BRIE ED TO PORT SHEPSTONE USING PARAGRA ED TO PORT SHEPSTONE TURN RIGHT TO F E, MBELE MKHIZE, MATOTO TURN AROUND NK.	UMEN DGE, II PH 01 (WAM	I FARM TURN OFF DIP NSINGIZI SCHOOL D10 DIRECT AND RETURN AMTOLO STORE ROAL	TANK, WESELI, 55 BACK TO P55 NYANDEZULU P55 0 A2408, SHIBE TO
12.3	FARM, S CROSS UNION M DROP O	DHLANGENI (BOUNDARIES), EZIMANGWENI, STAND PIPE, MSIKABA A2410, SANGWENI TA ROBOTS P55, FOSI, SHELLY BEACH BUS ST MOTORS, ST MIKES DROP OFF R620, UVON FF, FEDERATED TIMBERS, MANABA, LUCK D MARGATE TAXI.	XI RA OP, T GO BL	NK, BETHANI SPORT ( URN RIGHT AND JOIN JS STOP, DOUGLAS MI	GROUND, BUYANI, R620. PICK & PAY, TCHEL BIRD PARK



	<b>transport</b> Department:         Transport         Province of KwaZulu-Natal		GAZETTE LGKZNG63-2017- MAR REGION: ALL			
1)	Application Number: APP0086232	2)	Gazette Number: LGKZNG63-2017-MAR			
3)	Applicant: MM LUBANYANE ID NO. 4503115347089 Association: NYANDEZULU TAXI ASSOCIATION	4)	Applicant Address: P.O BOX 40887 PORT SHEPSTONE 4240			
5)	Existing Licence Holder: NOT APPLICABLE ID NO. NOT APPLICABLE	6)	Existing Licence Holder Address: NOT APPLICABLE			
7)	Type of application: NEW OPERATING LICENCE	8)	Operating Licence Number: NOTAVAILABLE			
9)	Vehicle Type: MINIBUS	10)	1 X 14 (SEATED) + 0 (STANDING)			
11)	Region: UGU-OGWINI					
12.1	GUGULETHU TO PORTSHEPSTONE.					
	1. GUGULETHU D916, OKHALWENI, MADLALA, FARM. NYANDEZULU RANK, KWANTAKA, BON BOTTLE STORE, MDLUNGWANA, SANGWENI R SETTLEMENT STORE, TURN LEFT IZOTSHA R CHURCH, KZT, JOIN N2 MARBURG AND TURN HOTEL, TURN LEFT ROBOTS AND RIGHT INTO	MELA CHUR RANK, BETE OBOTS, ZES RIGHT MAN	CH, FAITH CHURCH, KWATATA, NQOKO NIA, SPORT GROUND, FLUSNER FARM ST, APOSTODEN, MEMEZI, NORWEGIAN IDELA DRIVE GATES, PORT NATAL, TAJ			
	(THESE ARE PICKING AND DROPPINGS).					
	ALTERNATIVE 1.					
	GUGULETHU D916 OKHALWENI, MADLALA, RA TURN LEFT AT PLANGWENI, MATHANGE, MAE MCHUNU STORE, MBUMBAZI, TURN OFF NOR PICKUPS AND DROPS ON PARAGRAPH 01 TU SHEPSTONE TAXI RANK DIRECT AND RETURI	DLALA, MAN TON FARM, RN LEFT AT	NYANDEZULU TAXI RANK, PROCEED WITH			
	ALTERNATIVE 2.					
	GUGULETHU D916 OKHALWENI SPORT GROU MAFU, NO1. THINGWANA BRIDGE, MADWALEI MADWALENI, KWAMAFU NO.2, RAILWAY TRAC PARAGRAPH 02.	NI, MŹINDLE	, KWA MAFU, NO. 1 THINGWANA BRIDGE,			
	ALTERNATIVE 3.					
	GUGULETHU D916 OKHALWENI, MADLALA, NSANGWINI, MADLALA TURN RIGHT TO P55 NYANDEZU KWANTAKA, BOMELA, KWATATA, ASSEMBLIES OF GOD, SANGWENI, BUYANI, CROSS IZOTSHA ROBOTS P55, FOSI, TURN LEFT MYOLA, DRIVE INN, MC DONALD FARM, NASH GARAGE, BOBOYI R OSLO BEACH 01, OLSO BEACH 02, DAWN VIEW, SHIP WRECK, HOSPITAL, CORNER STREET, MCARTHUR STREET REYNOLD STREET, DENNIS SHEPSTONE STREET, QUARRY ROAD CROSS RO AT NELSON MANDELA DRIVE INTO RIDER STREET INTO PORT SHEPSTONE TAXI RANK DIRECT AN RETURN.					
12.2	NYANDEZULU TAXI RANK, MBUTHWENI, SHAE MAPHUMULO, NKOMO, DLANGENI ESIKHALEN BHULUNGA, THAFENI KWAHLONGWA, BHEQU PROCEED TO PORT SHEPSTONE USING PAR. PROCEED TO PORT SHEPSTONE TURN RIGH MASELE, MBELE MKHIZE, MATOTO TURN ARC TAXI RANK.	NI, NDUMEN J, BRIDGE, II AGRAPH 01 T TO KWAM	I FARM TURN OFF DIP TANK, WESELI, NSINGIZI SCHOOL D1055 BACK TO P55 DIRECT AND RETURN NYANDEZULU P55 AMTOLO STORE ROAD A2408, SHIBE TO			
12.3	FARM, STAND PIPE, MSIKABA A2410, SANGWI CROSS ROBOTS P55, FOSI, SHELLY BEACH B UNION MOTORS, ST MIKES DROP OFF R620, U	ENI TÁXI RA SUS STOP, T JVONGO BL	NK, BETHANI SPORT GROUND, BUYANI, URN RIGHT AND JOIN R620. PICK & PAY,			



			<b>transport</b> Department: Transport <b>Province of KwaZulu-Natal</b>		GAZETTE LGKZNG63-2017- MAR REGION: ALL	
			umber: APP0086235	2)	Gazette Number: LGKZNG63-2017-MAR	
1	ID I	plicant: MI NO. 741123 sociation:		4)	Applicant Address: PO BOX 1714 PONGOLA 3170	
			nce Holder: NOT APPLICABLE PPLICABLE	6)	Existing Licence Holder Address: NOT APPLICABLE	
7)	Туј	pe of appli	cation: NEW OPERATING LICENCE	8)	Operating Licence Number: NOTAVAILABLE	
9)	Ve	hicle Type:	MINIBUS	10)	1 X 15 (SEATED) + 0 (STANDING)	
11)	Re	gion: ZULL	JLAND			
12.1		NCONTSH	ANE TO PONGOLA.			
			OTSHANE TAXI RANK B TURN RIGHT TO P OCEED TO NAUDE STREET; TURN RIGHT I		PROCEED TO ONVERWACHT ROAD, AND TURN PONGOLA TAXI RANK AND RETURN.	
12.2		FROM POI RETURN.	NGOLA TAXI RANK, TURN LEFT JOIN NAUD	E STI	REET, TURN RIGHT TO ONVERWACHT AND	
12.3		PONGOLA	TO PONGOLA SUGAR MILL.			
		MILL AND	RETURN.		CEED AND TURN RIGHT TO PONGOLA SUGAR	
12.4		BOARDER CROSSIN( PROCEED	NGOLA TAXI RANK, JOIN N2 TO GOLELA CI 2 POST AND RETURN TO THE CROSSING, T 3 (JOZINI TURN OFF), TURN LEFT JOINING 9 TO KWASKIIEMELELE CROSS, TURN RIGH JASE TAXI RANK AND RETURN.	URN JOZII	LEFT JOIN N2, PROCEED TO INKONKONI NI ROAD AND PROCEED TO JOZINI TOWN,	
12.5		PONGOLA	TO NONGOMA.			
					RIGHT INTO R66, PROCEED TO MAGUDU ED INTO ULUNDI CITY COMPLEX TAXI RANK	
12.6		PONGOLA	TO DURBAN.			
		, MTUBATI ALONG R6	UBA, EMPANGENI ON N2, LEAVING THE N2	AT M	NG N2, TO GOGELA, PROCEED TO HLUHLUWE IOUNT EDGECOMBE, JOIN AND PROCEED TO ARGYLE ROAD, TURN RIGHT AT THE FIRST TO DURBAN TAXI RANK AND RETURN.	
12.7		ROAD, TU R34, PROO	RN LEFT INTO R33 TO PAULPIETTERSBUR	G, MF	CEED AND TURN LEFT JOIN COMMONDALE PEVANE, BLOEDRIVER, TURN RIGHT INTO ADENI ROAD, PROCEED TO N11, TURN RIGHT	
12.8		PONGOLA	TO PIETERMARITZBURG			
	FROM PONGOLA TAXI RANK, TURN RIGHT INTO N2, PROCEED TO COMMONDALE, TURN LEFT INTO R33, TO PAULPIETTERSBURG, VRYHEID, BLOODRIVER, DUNDEE, JOIN R68 AND PROCEED TO N11, TURN LEFT INTO FIRST ROBOTS AND PROCEED, TURN RIGHT INTO R74, TURN LEFT INTO N3, PROCEED TO ESTCOURT, MOOIRIVER, HOWICK, PROCEED AND TURN OFF TO GREYTOWN ROAD, TURN RIGHT TO THE FIRST ROBOTS INTO PIETERMARITZBURG CITY AND PROCEED TO CHURCH STREET AND RETURN.					
12.9		PONGOLA	TO PEIT RETIEF.			
			NGOLA TAXI RANK, TURN RIGHT INTO N2, AXI RANK AND RETURN.	PROC	CEED TO PIET RETIEF, TURN LEFT INTO PIET	
12.10	0		THORISED TAXI RANK IN IKHWEZI TO POIN PICKING UP OR SETTING DOWN OF PASS		/ITHIN THE PROVINCE OF KWAZULU-NATAL ERS EN ROUTE.	

# **CONTINUES ON PAGE 130 - PART 2**

This gazette is also available free online at www.gpwonline.co.za



KwaZulu-Natal Province KwaZulu-Natal Provinsie

Isifundazwe saKwaZulu-Natali

## Provincial Gazette • Provinsiale Koerant • Igazethi Yesifundazwe


(Registered at the post office as a newspaper) • (As 'n nuusblad by die poskantoor geregistreer) (Irejistiwee njengephephandaba eposihhovisi)

### PIETERMARITZBURG

Vol. 11

6 APRIL 2017 6 APRIL 2017 6 KUMBASA 2017 No. 1809

PART 2 OF 3





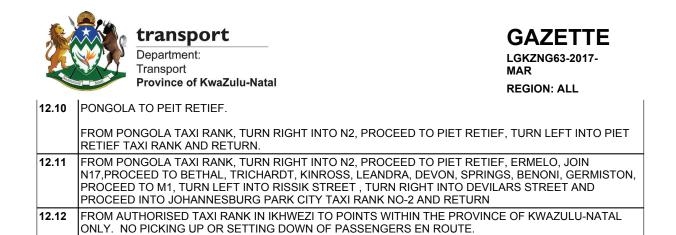


LGKZNG63-2017-MAR

#### **REGION: ALL**

- 12.11 FROM PONGOLA TAXI RANK, TURN RIGHT INTO N2, PROCEED TO PIET RETIEF, ERMELO, JOIN N17,PROCEED TO BETHAL, TRICHARDT, KINROSS, LEANDRA, DEVON, SPRINGS, BENONI, GERMISTON, PROCEED TO M1, TURN LEFT INTO RISSIK STREET, TURN RIGHT INTO DEVILARS STREET AND PROCEED INTO JOHANNESBURG PARK CITY TAXI RANK NO-2 AND RETURN
- 12.12 FROM PONGOLA TAXI RANK TURN LEFT INTO N2 AND RIGHT TO R66, PROCEED TO MAGUDU TOWN AND TURN RIGHT TO R60 AND PROCEED TO VRYHEID, R69, TURN INTO CHURCH STREET IN VRYHEID, TURN RIGHT INTO CICIL EMME STREET, TURN LEFT INTO UTRECHT STREET AND PROCEED TO VRYHEID TAXI RANK AND RETURN.

			transport			CA7ETTE
2			Department:			GAZETTE LGKZNG63-2017-
Z			Transport			MAR
	ANSON DA	2 SUM	Province of KwaZulu-Natal			REGION: ALL
1)	-	•	lumber: APP0086237	2)	Gazette Number: LGP	(ZNG63-2017-MAR
3)	ID I	plicant: BE NO. 530519 sociation:		4)	Applicant Address: PO BOX 1736 PONGOLA 3170	
5)			nce Holder: NOT APPLICABLE PPLICABLE	6)	Existing Licence Hole NOT APPLICABLE	der Address:
7)	Ту	pe of appli	cation: NEW OPERATING LICENCE	8)	Operating Licence N	umber: NOTAVAILABLE
9)	Vel	hicle Type:	MINIBUS	10)	1 X 15 (SEATED) + 0	(STANDING)
11)	Re	gion: ZULL	JLAND			
12.1		NCONTSH	IANE TO PONGOLA.			
			OTSHANE TAXI RANK B TURN RIGHT TO P OCEED TO NAUDE STREET; TURN RIGHT			
12.2		FROM POI RETURN.	NGOLA TAXI RANK, TURN LEFT JOIN NAUE	DE ST	REET, TURN RIGHT TO	O ONVERWACHT AND
12.3		PONGOLA	TO PONGOLA SUGAR MILL.			
		3. FROM P MILL AND	PONGOLA TAXI RANK, TURN LEFT JOIN N2 RETURN.	, PRO	CEED AND TURN RIGI	HT TO PONGOLA SUGAR
12.4		BOARDER CROSSING PROCEED	NGOLA TAXI RANK, JOIN N2 TO GOLELA C 2 POST AND RETURN TO THE CROSSING, 3 (JOZINI TURN OFF), TURN LEFT JOINING 9 TO KWASKIIEMELELE CROSS, TURN RIGI 9ASE TAXI RANK AND RETURN.	TURN JOZI	LEFT JOIN N2, PROCE NI ROAD AND PROCE	EED TO INKONKONI ED TO JOZINI TOWN,
12.5		PONGOLA	TO NONGOMA.			
			PONGOLA TAXI RANK, TURN LEFT INTO N2 D PROCEED TO NONGOMA TOWN AND PR JRN.			
12.6		AND TURN TURN RIG	NGOLA TAXI RANK TURN LEFT INTO N2 AN N RIGHT TO R60 AND PROCEED TO VRYHE HT INTO CICIL EMME STREET, TURN LEFT TAXI RANK AND RETURN.	EID, R	69, TURN INTO CHURO	CH STREET IN VRYHEID,
12.7		PONGOLA	TO DURBAN.			
	FROM PONGOLA TAXI RANK, TURN RIGHT INTO AND ALONG N2, TO GOGELA, PROCEED TO HLUHI , MTUBATUBA, EMPANGENI ON N2, LEAVING THE N2 AT MOUNT EDGECOMBE, JOIN AND PROCEED ALONG R67, TURN RIGHT AT THE FIRST INTERSECTION TO ARGYLE ROAD, TURN RIGHT AT THE F ROBOTS, PROCEED TO UMGENI ROAD AND TURN RIGHT TO DURBAN TAXI RANK AND RETURN.				JOIN AND PROCEED RN RIGHT AT THE FIRST	
12.8	P.8 FROM PONGOLA TAXI RANK, TURN RIGHT INTO N2, PROCEED AND TURN LEFT JOIN COMMONDAL ROAD, TURN LEFT INTO R33 TO PAULPIETTERSBURG, MPEVANE, BLOEDRIVER, TURN RIGHT INTO R34, PROCEED AND TURN LEFT TO UTRECHT, JOIN MADADENI ROAD, PROCEED TO N11, TURN RIGHT INTO NEWCASTLE TAXI RANK AND RETURN.				R, TURN RIGHT INTO	
12.9		PONGOLA	TO PIETERMARITZBURG			
		TO PAULP LEFT INTC ESTCOUR	NGOLA TAXI RANK, TURN RIGHT INTO N2, PIETTERSBURG, VRYHEID, BLOODRIVER, E D FIRST ROBOTS AND PROCEED, TURN RI T, MOOIRIVER, HOWICK, PROCEED AND T T ROBOTS INTO PIETERMARITZBURG CITY	oundi Ght I Turn	EE, JOIN R68 AND PRO NTO R74, TURN LEFT OFF TO GREYTOWN F	DCEED TO N11, TURN INTO N3, PROCEED TO ROAD, TURN RIGHT TO



			transport Department:			GAZETTE GKZNG63-2017-
4			Transport Province of KwaZulu-Natal			IAR REGION: ALL
1)	Ар	plication N	lumber: APP0086238	2)	Gazette Number: LGKZ	ZNG63-2017-MAR
3)	ID I	<b>NO</b> . 621004	9 KHUMALO 45377081 IKHWEZI LOCAL AND LONG DISTANCE TA	4)	Applicant Address: PO BOX 1207 PONGOLA	
5)			nce Holder: NOT APPLICABLE PPLICABLE	6)	3170 Existing Licence Holde NOT APPLICABLE	er Address:
7)	Туј	pe of appli	cation: NEW OPERATING LICENCE	8)	Operating Licence Nur	mber: NOTAVAILABLE
9)	Ve	hicle Type:	: MINIBUS	10)	1 X 22 (SEATED) + 0 (S	STANDING)
11)	Re	gion: ZULL	JLAND			
12.1		NCONTSH	IANE TO PONGOLA.			
			OTSHANE TAXI RANK B TURN RIGHT TO F OCEED TO NAUDE STREET; TURN RIGHT			
12.2		FROM PO RETURN.	NGOLA TAXI RANK, TURN LEFT JOIN NAU	DE ST	REET, TURN RIGHT TO	ONVERWACHT AND
12.3		PONGOLA	TO PONGOLA SUGAR MILL.			
		MILL AND				
12.4		BOARDER CROSSING PROCEED	NGOLA TAXI RANK, JOIN N2 TO GOLELA ( R POST AND RETURN TO THE CROSSING, G (JOZINI TURN OFF), TURN LEFT JOINING TO KWASKIIEMELELE CROSS, TURN RIG NASE TAXI RANK AND RETURN.	turn G Jozi	LEFT JOIN N2, PROCEE NI ROAD AND PROCEE	ED TO INKONKONI D TO JOZINI TOWN,
12.5		PONGOLA	TO NONGOMA.			
			PONGOLA TAXI RANK, TURN LEFT INTO N2 D PROCEED TO NONGOMA TOWN AND PF JRN.			
12.6		AND TURN TURN RIG	NGOLA TAXI RANK TURN LEFT INTO N2 A N RIGHT TO R60 AND PROCEED TO VRYHI HT INTO CICIL EMME STREET, TURN LEF TAXI RANK AND RETURN.	EID, R	69, TURN INTO CHURCH	H STREET IN VRYHEID,
12.7		PONGOLA	TO DURBAN.			
		FROM PONGOLA TAXI RANK, TURN RIGHT INTO AND ALONG N2, TO GOGELA, PROCEED TO HLUHLUW , MTUBATUBA, EMPANGENI ON N2, LEAVING THE N2 AT MOUNT EDGECOMBE, JOIN AND PROCEED ALONG R67, TURN RIGHT AT THE FIRST INTERSECTION TO ARGYLE ROAD, TURN RIGHT AT THE FIRS ROBOTS, PROCEED TO UMGENI ROAD AND TURN RIGHT TO DURBAN TAXI RANK AND RETURN.				
12.8	FROM PONGOLA TAXI RANK, TURN RIGHT INTO N2, PROCEED AND TURN LEFT JOIN COMMONDALE ROAD, TURN LEFT INTO R33 TO PAULPIETTERSBURG, MPEVANE, BLOEDRIVER, TURN RIGHT INTO R34, PROCEED AND TURN LEFT TO UTRECHT, JOIN MADADENI ROAD, PROCEED TO N11, TURN RIGHT INTO NEWCASTLE TAXI RANK AND RETURN.					, TURN RIGHT INTO
12.9		PONGOLA	TO PIETERMARITZBURG			
		TO PAULP LEFT INTC ESTCOUR	NGOLA TAXI RANK, TURN RIGHT INTO N2, PIETTERSBURG, VRYHEID, BLOODRIVER, D FIRST ROBOTS AND PROCEED, TURN R T, MOOIRIVER, HOWICK, PROCEED AND T ROBOTS INTO PIETERMARITZBURG CIT	DUND IGHT I FURN	EE, JOIN R68 AND PRO NTO R74, TURN LEFT IN OFF TO GREYTOWN RC	CEED TO N11, TURN NTO N3, PROCEED TO DAD, TURN RIGHT TO

	<b>transport</b> Department:         Transport         Province of KwaZulu-Natal	GAZETTE LGKZNG63-2017- MAR REGION: ALL			
12.10	PONGOLA TO PEIT RETIEF.				
	FROM PONGOLA TAXI RANK, TURN RIGHT INTO N2, PROCEED TO PIET RETIEI RETIEF TAXI RANK AND RETURN.	F, TURN LEFT INTO PIET			
12.11	FROM PONGOLA TAXI RANK, TURN RIGHT INTO N2, PROCEED TO PIET RETIEF, ERMELO, JOIN N17,PROCEED TO BETHAL, TRICHARDT, KINROSS, LEANDRA, DEVON, SPRINGS, BENONI, GERMISTON, PROCEED TO M1, TURN LEFT INTO RISSIK STREET, TURN RIGHT INTO DEVILARS STREET AND PROCEED INTO JOHANNESBURG PARK CITY TAXI RANK NO-2 AND RETURN				
12.12	FROM AUTHORISED TAXI RANK IN IKHWEZI TO POINTS WITHIN THE PROVINC ONLY. NO PICKING UP OR SETTING DOWN OF PASSENGERS EN ROUTE.	E OF KWAZULU-NATAL			

			transport Department: Transport Province of KwaZulu-Natal		GAZETTE LGKZNG63-2017- MAR REGION: ALL
1)	Ар	plication N	lumber: APP0086240	2)	Gazette Number: LGKZNG63-2017-MAR
3)	ID	plicant: BE NO. 530519 sociation:		4)	Applicant Address: PO BOX 1736 PONGOLA 3170
5)			nce Holder: NOT APPLICABLE PPLICABLE	6)	Existing Licence Holder Address: NOT APPLICABLE
7)	Туј	pe of appli	cation: NEW OPERATING LICENCE	8)	Operating Licence Number: NOTAVAILABLE
9)	Ve	hicle Type:	: MINIBUS	10)	1 X 15 (SEATED) + 0 (STANDING)
11)	Re	gion: ZULL	JLAND		
12.1		NCONTSH	IANE TO PONGOLA.		
			OTSHANE TAXI RANK B TURN RIGHT TO P OCEED TO NAUDE STREET; TURN RIGHT		PROCEED TO ONVERWACHT ROAD, AND TURN PONGOLA TAXI RANK AND RETURN.
12.2		FROM PO RETURN.	NGOLA TAXI RANK, TURN LEFT JOIN NAUE	DE ST	REET, TURN RIGHT TO ONVERWACHT AND
12.3		PONGOLA	TO PONGOLA SUGAR MILL.		
		MILL AND	RETURN.		CEED AND TURN RIGHT TO PONGOLA SUGAR
12.4		BOARDER CROSSINO PROCEED	NGOLA TAXI RANK, JOIN N2 TO GOLELA C R POST AND RETURN TO THE CROSSING, <sup>-</sup> G (JOZINI TURN OFF), TURN LEFT JOINING TO KWASKIIEMELELE CROSS, TURN RIGI NASE TAXI RANK AND RETURN.	TURN JOZI	I LEFT JOIN N2, PROCEED TO INKONKONI NI ROAD AND PROCEED TO JOZINI TOWN,
12.5		PONGOLA	TO NONGOMA.		
					RIGHT INTO R66, PROCEED TO MAGUDU ED INTO ULUNDI CITY COMPLEX TAXI RANK
12.6		AND TURN TURN RIG		ID, R	GHT TO R66, PROCEED TO MAGUDU TOWN 69, TURN INTO CHURCH STREET IN VRYHEID, 0 UTRECHT STREET AND PROCEED TO
12.7		PONGOLA	TO DURBAN.		
	FROM PONGOLA TAXI RANK, TURN RIGHT INTO AND ALONG N2, TO GOGELA, PROCEED TO HLUHLU , MTUBATUBA, EMPANGENI ON N2, LEAVING THE N2 AT MOUNT EDGECOMBE, JOIN AND PROCEED ALONG R67, TURN RIGHT AT THE FIRST INTERSECTION TO ARGYLE ROAD, TURN RIGHT AT THE FIRS ROBOTS, PROCEED TO UMGENI ROAD AND TURN RIGHT TO DURBAN TAXI RANK AND RETURN.				
12.8	8 FROM PONGOLA TAXI RANK, TURN RIGHT INTO N2, PROCEED AND TURN LEFT JOIN COMMONDALE ROAD, TURN LEFT INTO R33 TO PAULPIETTERSBURG, MPEVANE, BLOEDRIVER, TURN RIGHT INTO R34, PROCEED AND TURN LEFT TO UTRECHT, JOIN MADADENI ROAD, PROCEED TO N11, TURN RIGHT INTO NEWCASTLE TAXI RANK AND RETURN.				
12.9		PONGOLA	TO PIETERMARITZBURG		
		TO PAULF LEFT INTC ESTCOUR	PIETTERSBURG, VRYHEID, BLOODRIVER, E D FIRST ROBOTS AND PROCEED, TURN RIV	ound Ght I Urn	CEED TO COMMONDALE, TURN LEFT INTO R33 IEE, JOIN R68 AND PROCEED TO N11, TURN INTO R74, TURN LEFT INTO N3, PROCEED TO OFF TO GREYTOWN ROAD, TURN RIGHT TO I) PROCEED TO CHURCH STREET AND

		<b>transport</b> Department: Transport <b>Province of KwaZulu-Nat</b>	al	GAZETTE LGKZNG63-2017- MAR REGION: ALL	
12.10	PONGOLA	A TO PEIT RETIEF.			
		NGOLA TAXI RANK, TURN AXI RANK AND RETURN.	I RIGHT INTO N2, PROCEED TO PIE	T RETIEF, TURN LEFT INTO PIET	
12.11	FROM PONGOLA TAXI RANK, TURN RIGHT INTO N2, PROCEED TO PIET RETIEF, ERMELO, JOIN N17,PROCEED TO BETHAL, TRICHARDT, KINROSS, LEANDRA, DEVON, SPRINGS, BENONI, GERMISTON, PROCEED TO M1, TURN LEFT INTO RISSIK STREET, TURN RIGHT INTO DEVILARS STREET AND PROCEED INTO JOHANNESBURG PARK CITY TAXI RANK NO-2 AND RETURN				
12.12			IKHWEZI TO POINTS WITHIN THE F G DOWN OF PASSENGERS EN ROL		

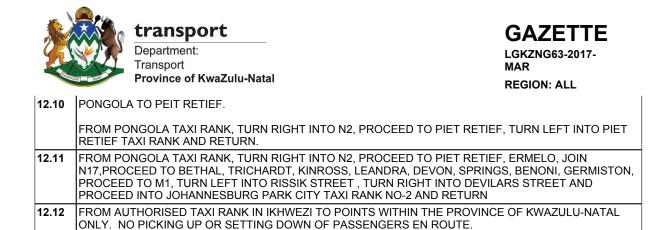
			transport Department: Transport Province of KwaZulu-Natal		GAZETTE LGKZNG63-2017- MAR	
			a anna a anna an anna an an an an an an		REGION: ALL	
1) 3)	Ap ID	<b>plicant:</b> LG <b>NO.</b> 621111	umber: APP0086241 NZIMANDE 10868087 IKHWEZI LOCAL AND LONG DISTANCE TA	2) 4)	Gazette Number: LGKZNG63-2017-MAR Applicant Address: PO BOX 2376 PONGOLA 3170	
5)			nce Holder: NOT APPLICABLE PPLICABLE	6)	Existing Licence Holder Address: NOT APPLICABLE	
7)	Ту	pe of appli	cation: NEW OPERATING LICENCE	8)	Operating Licence Number: NOTAVAILABLE	
9)	Ve	hicle Type:	MINIBUS	10)	1 X 15 (SEATED) + 0 (STANDING)	
11)	Re	gion: ZULL	JLAND			
12.1		NCONTSH	ANE TO PONGOLA.			
			OTSHANE TAXI RANK B TURN RIGHT TO P OCEED TO NAUDE STREET; TURN RIGHT		PROCEED TO ONVERWACHT ROAD, AND TURI PONGOLA TAXI RANK AND RETURN.	N
12.2		FROM POI RETURN.	NGOLA TAXI RANK, TURN LEFT JOIN NAUE	DE ST	REET, TURN RIGHT TO ONVERWACHT AND	
12.3		PONGOLA	TO PONGOLA SUGAR MILL.			
		3. FROM P MILL AND		, PRO	CEED AND TURN RIGHT TO PONGOLA SUGAF	२
12.4		BOARDER CROSSING PROCEED		TURN i JOZI	I LEFT JOIN N2, PROCEED TO INKONKONI INI ROAD AND PROCEED TO JOZINI TOWN,	
12.5		PONGOLA	TO NONGOMA.			
		TOWN ANI AND RETU	JRN.	ROCE	ED INTO ULUNDI CITY COMPLEX TAXI RANK	
12.6		AND TURN TURN RIG		EID, R	GHT TO R66, PROCEED TO MAGUDU TOWN 269, TURN INTO CHURCH STREET IN VRYHEID, D UTRECHT STREET AND PROCEED TO	,
12.7		PONGOLA	TO DURBAN.			
	FROM PONGOLA TAXI RANK, TURN RIGHT INTO AND ALONG N2, TO GOGELA, PROCEED TO HLUHLU , MTUBATUBA, EMPANGENI ON N2, LEAVING THE N2 AT MOUNT EDGECOMBE, JOIN AND PROCEED ALONG R67, TURN RIGHT AT THE FIRST INTERSECTION TO ARGYLE ROAD, TURN RIGHT AT THE FIRS ROBOTS, PROCEED TO UMGENI ROAD AND TURN RIGHT TO DURBAN TAXI RANK AND RETURN.				MOUNT EDGECOMBE, JOIN AND PROCEED TO ARGYLE ROAD, TURN RIGHT AT THE FIRST	
12.8	8 FROM PONGOLA TAXI RANK, TURN RIGHT INTO N2, PROCEED AND TURN LEFT JOIN COMMONDALE ROAD, TURN LEFT INTO R33 TO PAULPIETTERSBURG, MPEVANE, BLOEDRIVER, TURN RIGHT INTO R34, PROCEED AND TURN LEFT TO UTRECHT, JOIN MADADENI ROAD, PROCEED TO N11, TURN RIGHT INTO NEWCASTLE TAXI RANK AND RETURN.					•
12.9		PONGOLA	TO PIETERMARITZBURG			
		TO PAULP LEFT INTC ESTCOUR	IETTERSBURG, VRYHEID, BLOODRIVER, E ) FIRST ROBOTS AND PROCEED, TURN RI	ound Ght I Turn	CEED TO COMMONDALE, TURN LEFT INTO R3 DEE, JOIN R68 AND PROCEED TO N11, TURN INTO R74, TURN LEFT INTO N3, PROCEED TO OFF TO GREYTOWN ROAD, TURN RIGHT TO D PROCEED TO CHURCH STREET AND	3,

		transport Department: Transport Province of KwaZulu-Nat	al	GAZETTE LGKZNG63-2017- MAR REGION: ALL	
12.10	PONGOLA	A TO PEIT RETIEF.			
		NGOLA TAXI RANK, TURN AXI RANK AND RETURN.	RIGHT INTO N2, PROCEED TO PIET	RETIEF, TURN LEFT INTO PIET	
12.11	FROM PONGOLA TAXI RANK, TURN RIGHT INTO N2, PROCEED TO PIET RETIEF, ERMELO, JOIN N17,PROCEED TO BETHAL, TRICHARDT, KINROSS, LEANDRA, DEVON, SPRINGS, BENONI, GERMISTON, PROCEED TO M1, TURN LEFT INTO RISSIK STREET, TURN RIGHT INTO DEVILARS STREET AND PROCEED INTO JOHANNESBURG PARK CITY TAXI RANK NO-2 AND RETURN				
12.12			IKHWEZI TO POINTS WITHIN THE PRO G DOWN OF PASSENGERS EN ROUTI		

			<b>transport</b> Department: Transport Province of KwaZulu-Natal		GAZETTE LGKZNG63-2017- MAR REGION: ALL	
1)	Ар	plication N	lumber: APP0086261	2)	Gazette Number: LGKZNG63-2017-MAR	
3)	ID I	<b>NO</b> . 58101	D LUSHABA 00841086 IKHWEZI LOCAL AND LONG DISTANCE TA	4)	Applicant Address: PO BOX 1238 PONGOLA	
					3170	
5)			nce Holder: NOT APPLICABLE APPLICABLE	6)	Existing Licence Holder Address: NOT APPLICABLE	
7)	Туј	pe of appli	cation: NEW OPERATING LICENCE	8)	Operating Licence Number: NOTAVAILABLE	
9)	Ve	hicle Type	: MINIBUS	10)	1 X 15 (SEATED) + 0 (STANDING)	
11)		aion: ZULl				
12.1		<u> </u>	IANE TO PONGOLA.			
12.1		FROM NC			PROCEED TO ONVERWACHT ROAD, AND TURN PONGOLA TAXI RANK AND RETURN.	
12.2		FROM PO RETURN.	NGOLA TAXI RANK, TURN LEFT JOIN NAUI	DE ST	REET, TURN RIGHT TO ONVERWACHT AND	
12.3		PONGOLA	A TO PONGOLA SUGAR MILL.			
		3. FROM F MILL AND		, PRO	CEED AND TURN RIGHT TO PONGOLA SUGAR	
12.4		BOARDEF CROSSIN PROCEED	NGOLA TAXI RANK, JOIN N2 TO GOLELA C R POST AND RETURN TO THE CROSSING, G (JOZINI TURN OFF), TURN LEFT JOINING TO KWASKIIEMELELE CROSS, TURN RIGI NASE TAXI RANK AND RETURN.	TURN i JOZI	LEFT JOIN N2, PROCEED TO INKONKONI NI ROAD AND PROCEED TO JOZINI TOWN,	
12.5		PONGOLA	A TO NONGOMA.			
					RIGHT INTO R66, PROCEED TO MAGUDU ED INTO ULUNDI CITY COMPLEX TAXI RANK	
12.6		AND TURI TURN RIG		EID, R	GHT TO R66, PROCEED TO MAGUDU TOWN 69, TURN INTO CHURCH STREET IN VRYHEID, 0 UTRECHT STREET AND PROCEED TO	
12.7		PONGOLA	A TO DURBAN.			
		FROM PONGOLA TAXI RANK, TURN RIGHT INTO AND ALONG N2, TO GOGELA, PROCEED TO HLUHLUW , MTUBATUBA, EMPANGENI ON N2, LEAVING THE N2 AT MOUNT EDGECOMBE, JOIN AND PROCEED ALONG R67, TURN RIGHT AT THE FIRST INTERSECTION TO ARGYLE ROAD, TURN RIGHT AT THE FIRS ROBOTS, PROCEED TO UMGENI ROAD AND TURN RIGHT TO DURBAN TAXI RANK AND RETURN.				
12.8	FROM PONGOLA TAXI RANK, TURN RIGHT INTO N2, PROCEED AND TURN LEFT JOIN COMMONDALE ROAD, TURN LEFT INTO R33 TO PAULPIETTERSBURG, MPEVANE, BLOEDRIVER, TURN RIGHT INTO R34, PROCEED AND TURN LEFT TO UTRECHT, JOIN MADADENI ROAD, PROCEED TO N11, TURN RIGH INTO NEWCASTLE TAXI RANK AND RETURN.					
12.9		PONGOLA	TO PIETERMARITZBURG			
		TO PAULF LEFT INTO ESTCOUF	PIETTERSBURG, VRYHEID, BLOODRIVER, I D FIRST ROBOTS AND PROCEED, TURN RI	ound Ght I Turn	CEED TO COMMONDALE, TURN LEFT INTO R33, EE, JOIN R68 AND PROCEED TO N11, TURN NTO R74, TURN LEFT INTO N3, PROCEED TO OFF TO GREYTOWN ROAD, TURN RIGHT TO PROCEED TO CHURCH STREET AND	

		transport Department: Transport Province of KwaZulu-Nat	al	GAZETTE LGKZNG63-2017- MAR REGION: ALL	
12.10	PONGOLA	A TO PEIT RETIEF.			
		NGOLA TAXI RANK, TURN AXI RANK AND RETURN.	I RIGHT INTO N2, PROCEED TO PIE	T RETIEF, TURN LEFT INTO PIET	
12.11	FROM PONGOLA TAXI RANK, TURN RIGHT INTO N2, PROCEED TO PIET RETIEF, ERMELO, JOIN N17,PROCEED TO BETHAL, TRICHARDT, KINROSS, LEANDRA, DEVON, SPRINGS, BENONI, GERMISTON, PROCEED TO M1, TURN LEFT INTO RISSIK STREET, TURN RIGHT INTO DEVILARS STREET AND PROCEED INTO JOHANNESBURG PARK CITY TAXI RANK NO-2 AND RETURN				
12.12			IKHWEZI TO POINTS WITHIN THE PI G DOWN OF PASSENGERS EN ROU		

1)			transport Department: Transport Province of KwaZulu-Natal	2)	Gazette Number: LGł	GAZETTE LGKZNG63-2017- MAR REGION: ALL
	•••		BONGENI ELLIOT NDLANGAMANDLA	2) 4)	Applicant Address:	VZING03-2017-IMAR
5,	ID N	<b>IO</b> . 48070		,	P O BOX 520 PONGOLA 3170	
5)			nce Holder: NOT APPLICABLE APPLICABLE	6)	Existing Licence Hole NOT APPLICABLE	der Address:
7)	Тур	e of appli	cation: NEW OPERATING LICENCE	8)	Operating Licence N	umber: NOTAVAILABLE
9)	Veh	icle Type	: MINIBUS	10)	1 X 15 (SEATED) + 0	(STANDING)
<u> </u>		jion: ZULl				
12.1	٢	NCONTSH	IANE TO PONGOLA.			
			OTSHANE TAXI RANK B TURN RIGHT TO P OCEED TO NAUDE STREET; TURN RIGHT			
12.2		FROM PO RETURN.	NGOLA TAXI RANK, TURN LEFT JOIN NAUI	DE ST	REET, TURN RIGHT TO	O ONVERWACHT AND
12.3	F	PONGOLA	A TO PONGOLA SUGAR MILL.			
			PONGOLA TAXI RANK, TURN LEFT JOIN N2 RETURN.	, PRO	CEED AND TURN RIGI	HT TO PONGOLA SUGAR
12.4	E (	BOARDEF CROSSIN PROCEED	NGOLA TAXI RANK, JOIN N2 TO GOLELA C R POST AND RETURN TO THE CROSSING, G (JOZINI TURN OFF), TURN LEFT JOINING TO KWASKIIEMELELE CROSS, TURN RIG NASE TAXI RANK AND RETURN.	TURN ; JOZI	LEFT JOIN N2, PROCE	EED TO INKONKONI ED TO JOZINI TOWN,
12.5	F	PONGOLA	A TO NONGOMA.			
	1		PONGOLA TAXI RANK, TURN LEFT INTO N2 D PROCEED TO NONGOMA TOWN AND PF JRN.			
12.6	/   1	AND TURI TURN RIG	NGOLA TAXI RANK TURN LEFT INTO N2 AN N RIGHT TO R60 AND PROCEED TO VRYHE SHT INTO CICIL EMME STREET, TURN LEFT TAXI RANK AND RETURN.	EID, R	69, TURN INTO CHUR	CH STREET IN VRYHEID,
12.7	F	PONGOLA	TO DURBAN.			
	FROM PONGOLA TAXI RANK, TURN RIGHT INTO AND ALONG N2, TO GOGELA, PROCEED TO HLUHL , MTUBATUBA, EMPANGENI ON N2, LEAVING THE N2 AT MOUNT EDGECOMBE, JOIN AND PROCEED ALONG R67, TURN RIGHT AT THE FIRST INTERSECTION TO ARGYLE ROAD, TURN RIGHT AT THE F ROBOTS, PROCEED TO UMGENI ROAD AND TURN RIGHT TO DURBAN TAXI RANK AND RETURN.					JOIN AND PROCEED RN RIGHT AT THE FIRST
12.8	.8 FROM PONGOLA TAXI RANK, TURN RIGHT INTO N2, PROCEED AND TURN LEFT JOIN COMMONDAL ROAD, TURN LEFT INTO R33 TO PAULPIETTERSBURG, MPEVANE, BLOEDRIVER, TURN RIGHT INTO R34, PROCEED AND TURN LEFT TO UTRECHT, JOIN MADADENI ROAD, PROCEED TO N11, TURN RI INTO NEWCASTLE TAXI RANK AND RETURN.					R, TURN RIGHT INTO
12.9	F	PONGOLA	A TO PIETERMARITZBURG			
	T L E	TO PAULF LEFT INT( ESTCOUF	NGOLA TAXI RANK, TURN RIGHT INTO N2, PIETTERSBURG, VRYHEID, BLOODRIVER, I D FIRST ROBOTS AND PROCEED, TURN RI RT, MOOIRIVER, HOWICK, PROCEED AND T T ROBOTS INTO PIETERMARITZBURG CITY	ound Ght I Turn	EE, JOIN R68 AND PR( NTO R74, TURN LEFT OFF TO GREYTOWN F	DCEED TO N11, TURN INTO N3, PROCEED TO ROAD, TURN RIGHT TO



K		24	transport			•	* <b>7</b> 6776
2			transport Department:				AZETTE
			Transport			LGP	(ZNG63-2017- R
	ALCOLOXICS.	2 Martin	Province of KwaZulu-Natal			REC	BION: ALL
1)	Ар	plication N	umber: APP0086264		2)	Gazette Number: LGKZNO	G63-2017-MAR
3)	ID I	<b>NO</b> . 580410	ESIMELANE 00578087 IKHWEZI LOCAL AND LONG DISTAI		4)	Applicant Address: PO BOX 1307 PONGOLA KWA-ZULU NATAL 3170	
5)		Existing Licence Holder: NOT APPLICABLE ID NO. NOT APPLICABLE			6)	Existing Licence Holder / NOT APPLICABLE	Address:
7)	Ту	pe of appli	cation: NEW OPERATING LICENCE		8)	Operating Licence Numb	er: NOTAVAILABLE
9)	Vel	hicle Type:	MIDIBUS		10)	1 X 0 (SEATED) + 0 (STAM	NDING)
		gion: ZULL					
12.1		NCONTSH	ANE TO PONGOLA.				
		FROM NCOTSHANE TAXI RANK B TURN RIGHT TO P343, PROCEED TO ONVERWACHT ROAD, AND TURN RIGHT PROCEED TO NAUDE STREET; TURN RIGHT INTO PONGOLA TAXI RANK AND RETURN.					
12.2		FROM POI RETURN.	NGOLA TAXI RANK, TURN LEFT JOI	IN NAUD	EST	REET, TURN RIGHT TO ON	VERWACHT AND
12.3		PONGOLA	TO PONGOLA SUGAR MILL.				
		MILL AND					
12.4		BOARDER CROSSING PROCEED	NGOLA TAXI RANK, JOIN N2 TO GC POST AND RETURN TO THE CROS G (JOZINI TURN OFF), TURN LEFT J TO KWASKIIEMELELE CROSS, TU JASE TAXI RANK AND RETURN.	SSING, T JOINING	URN JOZII	LEFT JOIN N2, PROCEED NI ROAD AND PROCEED T	TO INKONKONI O JOZINI TOWN,
12.5		PONGOLA	TO NONGOMA.				
			PONGOLA TAXI RANK, TURN LEFT I D PROCEED TO NONGOMA TOWN JRN.				
12.6		AND TURN TURN RIG	NGOLA TAXI RANK TURN LEFT INT NRIGHT TO R60 AND PROCEED TO HT INTO CICIL EMME STREET, TUP TAXI RANK AND RETURN.	VRYHE	ID, R	69, TURN INTO CHURCH S	TREET IN VRYHEID,
12.7		PONGOLA	TO DURBAN.				
		, MTUBATI ALONG R6	NGOLA TAXI RANK, TURN RIGHT IN UBA, EMPANGENI ON N2, LEAVING 37, TURN RIGHT AT THE FIRST INTE PROCEED TO UMGENI ROAD AND	THE N2	AT N ION T	IOUNT EDGECOMBE, JOIN O ARGYLE ROAD, TURN F	I AND PROCEED RIGHT AT THE FIRST
12.8		ROAD, TU R34, PRO(	NGOLA TAXI RANK, TURN RIGHT IN RN LEFT INTO R33 TO PAULPIETTE CEED AND TURN LEFT TO UTRECH CASTLE TAXI RANK AND RETURN.	ERSBUR	G, MF	PEVANE, BLOEDRIVER, T	JRN RIGHT INTO
12.9		PONGOLA	TO PIETERMARITZBURG				
		TO PAULP LEFT INTC ESTCOUR	NGOLA TAXI RANK, TURN RIGHT IN IETTERSBURG, VRYHEID, BLOODF FIRST ROBOTS AND PROCEED, T T, MOOIRIVER, HOWICK, PROCEEI FROBOTS INTO PIETERMARITZBU	RIVER, D TURN RIC D AND TI	UNDI GHT I URN (	EE, JOIN R68 AND PROCE NTO R74, TURN LEFT INTO OFF TO GREYTOWN ROAI	ED TO N11, TURN D N3, PROCEED TO D, TURN RIGHT TO

		transport Department: Transport Province of KwaZulu-Nat	al	GAZETTE LGKZNG63-2017- MAR REGION: ALL		
12.10	PONGOLA TO PEIT RETIEF.					
	FROM PONGOLA TAXI RANK, TURN RIGHT INTO N2, PROCEED TO PIET RETIEF, TURN LEFT INTO PIET RETIEF TAXI RANK AND RETURN.					
12.11	FROM PONGOLA TAXI RANK, TURN RIGHT INTO N2, PROCEED TO PIET RETIEF, ERMELO, JOIN N17,PROCEED TO BETHAL, TRICHARDT, KINROSS, LEANDRA, DEVON, SPRINGS, BENONI, GERMISTON, PROCEED TO M1, TURN LEFT INTO RISSIK STREET, TURN RIGHT INTO DEVILARS STREET AND PROCEED INTO JOHANNESBURG PARK CITY TAXI RANK NO-2 AND RETURN					
12.12	FROM AUTHORISED TAXI RANK IN IKHWEZI TO POINTS WITHIN THE PROVINCE OF KWAZULU-NATAL ONLY. NO PICKING UP OR SETTING DOWN OF PASSENGERS EN ROUTE.					

		<b>transport</b> Department: Transport Province of KwaZulu-Natal		GAZETTE LGKZNG63-2017- MAR REGION: ALL
1)	Application N	Number: APP0086267	2)	Gazette Number: LGKZNG63-2017-MAR
3)	Applicant: M ID NO. 85041 Association:		4)	Applicant Address: P O BOX 898 LADYSMITH KWAZULU-NATAL 3370
5)	Existing Lice ID NO. NOT A	nce Holder: NOT APPLICABLE APPLICABLE	6)	Existing Licence Holder Address: NOT APPLICABLE
7)	Type of appli	cation: NEW OPERATING LICENCE	8)	Operating Licence Number: NOTAVAILABLE
9)	Vehicle Type	: MINIBUS	10)	1 X 15 (SEATED) + 0 (STANDING)
11)	Region: UTH	UKELA		
12.1	LUDIMBI F DROPPIN LADYSMI LADYSMI MAHLABA HELPMEK TURN RIG TURN LEF TURN RIG	PRIMARY SCHOOL, TURN LEFT HLONY, G OF PASSENGERS ALLOWED ) KWAM TH ROAD, TURN LEFT EZINKANTOLO, K TH ROAD, TURN RIGHT NHLALAKAHLE ATHINI RESIDENTS NEAR HADEBE RESI (AAR ROAD, TURN LEFT TO N11 TO SHI GHT TO HYDE STREET, INTO GROUP, B TT TO EGERTON DRIVE, TURN RIGHT T GHT TO MURCHISON STREET, TURN LE TO QUEEN STREET , TO POORT ROAD,	aná, str ankanda (Wa Shez Mission Idents, e Epstone Ack to h 'o diamai (Ft to al	NOGEJANE, MANGWENI, MHLONGAMVULA, AIGHT TO WEENEN TAXI RANK (ONLY ANE, TO NTOKOZWENI PRIMARY SCHOOL, ZI RESIDENTS, FROM EZINKANTOLO BACK TO , BACK TO LADYSMITH ROAD, TURN RIGHT BACK TO LADYSMITH ROAD, TURN LEFT TO E ROAD, TURN LEFT TO FAIRDOUGH STREET IYDE STREET AND FAIRDOUGH STREET, VA STREET, CONVENT STREET (DROP OFF), EXANDRA STREET, TURN RIGHT TO LYLLE EFT BATTERY STREET TO HOSPITAL AND INTO

		<b>transport</b> Department: Transport Province of KwaZulu-Natal		GAZETTE LGKZNG63-2017- MAR REGION: ALL
1)	Application N	Jumber: APP0086273	2)	Gazette Number: LGKZNG63-2017-MAR
3)	Applicant: Z. ID NO. 64031	R. BUTHELEZI	4)	Applicant Address: P.O BOX 81327 OSIZWENI NEWCASTLE
5)	Existing Lice ID NO. NOT A	nce Holder: NOT APPLICABLE APPLICABLE	6)	2952 <b>Existing Licence Holder Address:</b> NOT APPLICABLE
7)	Type of appli	cation: NEW OPERATING LICENCE	8)	Operating Licence Number: NOTAVAILABLE
9) 11)	Vehicle Type Region: AMA		10)	1 X 15 (SEATED) + 0 (STANDING)
12.1	FROM OS	IZWENI TO MADADENI FROM OSIZWENI T OAD TRANSPORT TO JOIN P483 AT EMPC		SHIP ALL SECTIONS USING AUTHORISED I TEKU,KHUZANI THEN TURN RIGHT AT TEKU
12.2	PASSING BREUERY		RIGHT	TO JOIN BR2 INTO MADADENI PASSING TRANSPORT ROUTE VIA MADADENI SHOPPING
12.3	<ul> <li>CENTER, AMAJUBA REGIONAL OFFICE USE ALL RANKING AND SHOPPING FACILITIES.</li> <li>OSIZWENI TO NEWCASTLE AND RETURNA. FROM OSIZWENI SECTION A, D&amp;F VIA TOP RANK, WARD FIVE TOWARDS EMPOMPINI AND JOIN MAIN ROAD P483 JOIN N11 TURN RIGHT INTO ALLEN STREET TURN LEFT INTO KIRKLANDS STREET, TURN INTO VOORTREKKER STREET INTO NEWCASTLE TAXI RANK.RETURN: SAME AS FORWARD ROUTERESTRICTION: NO RESTRICTION TO AND FROM.B. FROM OSIZWENI SECTION C, D &amp; F PASS MAKHANYA EMAFOUR, JAKKALSPAN AND JOIN P483 TURN N11, TURN RIGHT INTO ALLEN STREET LEFT INTO KIRKLAND STREET, TURN RIGHT INTO VOORTREKKER STREET INTO NEWCASTLE TAXI RANK.RETURN: SAME AS FORWARD ROUTE.RESTRICTION: NO RESTRICTION TO AND FROM.C. FROM OSIZWENI SECTION C, D &amp; F EMATHANGINI, EMAROMENI, ESITOLO, ESIMBOMVINI,XOLANI TOWARDS EMPOMPINI AND JOIN P483, TURN RIGHT INTO HARDWICK STREET, LEFT INTO HARDING STREET, RIGHT INTO ALLEN STREET, LEFT INTO SUTHERLAND, TURNRIGHT INTO VOORTREKKER STREET INTO NEWCASTLE TAXI RANK. RETURN:SAME AS FORWARD ROUTERESTRICTION TO AND FROM.D.FROM OSIZWENI SECTION C, D &amp; F PASS KHUZANI, MANZANA , AND JOIN P483, TURN RIGHT INTO ASIPHEPE ROAD, ALBERT WESSELS ROAD, TURN RIGHT INTO HARDWICK STREET, LEFT INTO MURCHISON STREET, TURN RIGHT INTO VOORTREKKER STREET INTO NEWCASTLE TAXI RANK. RETURN:SAME AS FORWARD ROUTE, RESTRICTION:NO RESTRICTION TO AND FROM.E. FROM MNDOZO VIA DICKS, J OIN P483, TURN RIGHT INTO ASIPHEPHE ROAD, ALBERT WESSELS STREET , TURN RIGHT INTO ALBERT WESSELS STREET, TURN RIGHT INTO FARRADAY STREET, RIGHT INTO ASIPHEPHE ROAD, INTO ALBERT WESSELS STREET, TURN RIGHT INTO FARRADAY STREET, RIGHT INTO ASIPHEPHE ROAD, INTO ALBERT INTO MURCHISON STREET, TURN RIGHT INTO ASIPHEPHE ROAD, INTO ALBERT WESSELS STREET, TURN RIGHT INTO FARRADAY STREET RIGHT INTO ASIPHEPHE ROAD, INTO ALBERT WESSELS STREET, TURN RIGHT INTO FARRADAY STREET INTO MURCHISON STREET, LEFT INTO MURCHISON STREET, TURN RIGHT INTO FARRADAY STREET INTO NEWCASTLE TAXI</li> </ul>			
12.4	STREET,1 VOLKRUS	URN LEFT INTO ALLEN STREET, INTO P35	54T,IN	) VOORTREKAAR,TURN LEFT INTO KIRKLAND TO N11-4,PASS CHARLESTOWN,PASS ) ERMELO WITH KERK STREET AND TURN
12.5	STREET,1 ROAD,TU ROAD,INT STILWATE VRYHEID	ENIFROM NEWCASTLE TAXI RANK,INTO V TURN RIGHT TO ALLEN STREET VIA ARBC RN RIGHT TO P486 VIA BLAUCHBOSCH TO TERSECTION ENTER P41(R34),TURN LEFT ER BP GARAGE TO VRYHEID,TURN RIGHT PASS MELMOTH,TURN LEFT TO ENKWAL ENI MAIN ROAD,TURN RIGHT AT BOXER S	OR PAF O UTR AT BL AT CI INI ND	ECHT,TURNRIGHT TO UTRECHT LOOD RIVER ON P41(R33) AND R34 VIA ROSS ROADS TO PP523(R34) VAI- DUNDULU AREA,INTO P47(R34) INTO
12.6	VOORTEH PARK SUI UTRECHT P34-3(R33 (R33) VIA	(KER STREET,TURN LEFT TO KIRKLAND S RBURB,TURN LEFT TO N11 TURN RIGHT T ROAD INTERSECTION ENTER P41(R34),T	STREE TO P48 TURN I GHT AT TA LOU	

	transport         Department:         Transport         Province of KwaZulu-Natal	GAZETTE LGKZNG63-2017- MAR REGION: ALL
12.7	NEWCASTLE TO JOHANNESBURG FROM NEWCASTLE TAXI RANK, JOIN VOO TO KIRKLAND STREET, TURN LEFT TO ALLEN STREET, TURN LEFT TO N11 TO STREET, TURN LEFT TO ALLEN STREET, TURN LEFTTO N11 TO R23 UNTIL PIE VOLKRUST TURN LEFT INTO R23, PASS GREYLINGSTRAD, BALFOUR, TURN R M2, OFF TO HARROW, INTO ANDERSON, TURN RIGHT TO RISSIK STREET, TUR DEVILLIERS, TURN LEFT INTO WANDERERS, INTO PARK CITY RANK. RETURN ARK CITY RANK, DEVILLIERS STREET, TURN LEFT HARRISON STREET, TURN COMMISSIONER STREET, TURN LEFT INTO SIMMOND STREET, INTO M2 EAST CONTINUE WITH SAME ROUTE.	D R23 UNTIL PIENAAR ENAAR STREET IN IGHT INTO N3,TURN INTO RN RIGHT TO JOUNEY,DEPART FROM RIGHT INTO
12.8	NEWCASTLE TO VRYHEID SIZWE TAXI RANK IN NEWCASTLE TO JOIN VOOR LEFT INTO MARRCHISON STREET, RIGHT INTO ALLEN STREET CONTINUE W ROAD, TURN RIGHT TO R34 ROAD, TURN LEFT AT BLLOD RIVER TO R34 ROA STREET UP TO VRYHEID STATION TAXI RANK AND RETURN OVER THE SAM PASSENGER TO BE PICKED AND DROPPED OF AT BLOOD RIVER ONLY.	/ITH N11,TURN RIGHT P483 D INTO VRYHEID JOIN KERK
12.9	NEWCASTLE TO PAULPIETERSBURG FROM NEWCASTLE TAXI RANK JOIN V TURN LEFT INTO MARCHISON STREET RIGHT INTO ALLEN STREET, TURN LE TO JOIN P483 TURN RIGHT R34 TURN LEFT AT BLOOD RIVER TO R34 TOWAI STILL WATER TURN LEFT INTO PAULPIETERSBURG TAXI RANK, RETURN OV	EFT INTO N11 TURN RIGHT RDS STILL WATER,FROM
12.10	NEWCASTLE TO ULUNDI FROM NEWCASTLE TAXI RANK JOIN VOORTREKKE MARCHISON STREET,RIGHT INTO ALLEN STREET,TURN LEFT INTO N11,TUR P483,TURN RIGHT R34,TURN LEFT AT BLOOD RIVER TO R34 TOWARDS STIL TOWARDS VRYHEID AND TURN RIGHT TO JOIN MEMOTH ROAD UNTIL INTO PROCEED UNTIL ULUNDI TAXI RANK AND RETURN ALONG THE SAME ROUT	RN RIGHT TO JOIN L WATER CONTINUE ULUNDI TURN OFF
12.11	OSIZWENI TO UTRECHT & RETURN (A) FROM OSIZWENI SECTION C,D&E VIA EMPOMPINI JOIN P483 ROAD VIA KUBEKA STAND ESHLAHLENI JACKALASPA MNDOZO SCHOOL KHUMALO STAND, ESITESHINI, RAUTMANS DAIRY STOP, KWACELE STOP VIA EITHER WHITE CITY EMADALENI TO UTRECHT TAXI RA FORWARD ROUTE RESTRICTION: NO RESTRICTION TO AND FROM(B) FROM MAKHANYA,EMA FOUR P483 ROAD VIA ENYONINI STOP,EMASANGWENI STO STOP,ZIMBUTB AREA VIA EITHER WHITE CITY OR EMADELENI UNTIL UTREC SAME AS FORWARD ROUTE. RESTRICTION: NO RESTRICTION TO AND FROM &E VIA TOP RANK,EMATHANGINI,EMAROMENI ESITOLO ESIBOMVU XOLANI P483 ROAD TO DICK TURN OFF MNDOZO BUS STOP TO MADELENI UNTIL UT RETURN: SAME AS FORWARD ROUTE.RESTRICTION: NO RESTRICTION TO A OSIZWENI SECTION C,D &E VIA KHUZANI,MANZANA & JOIN MAIN ROAD TO F MNDOZO BUS STOP ZIMBUTHU AREA,KWACELE STOP VIA WHITE CITY OR E TAXI RANK. RETURN:SAME AS INWARD ROUTE.RESTRICTION: NORESTRICT	AN, DICKS TURN OFF ZIMBUTHU AREA STOP, NK. RETURN AS SAME AS I OSIZWENI SECTION VIA DP DICKS BUS CHT TAXI RANK.RETURN: M.(C) FROM OSIZWENI C, D TOWARDS EMPOMPINI VIA TRECHT TAXI RANK. AND FROM.(D)FROM P483 DICKS TURN OFF EMADELENI UNTIL UTRECHT
12.12	NEWCASTLE - PIET RETIEFFROM NEWCASTLE TAXI RANK, INTO TERMINUS VOORTRKKER STREET, TURN LEFT TO KIRKLAND STREET, TURN LEFT TO AI TO N11, PASS CHARLESTORM, INTO LANGSNEK STREET AT VOLKRUST, TUF STREET INTO R543, PASS VUKUZAKHE TOWNSHIP INTO VAN REBECK STREI TURN LEFT TO KRUGER STREET INTO R543, PASS DURKERS DORP (MAPOL PIET RETIEF, TURN RIGHT TO ZUIDEND STREET, TURN LEFT INTO WESTEND TAXI RANK.	LLEN STREET,TURN LEFT RN RIGHT AT DE KOCK ET AT WAKKERSTROOM, A) INTO KERK STREET AT
12.13	NEWCASTLE - DURBANFROM NEWCASTLE TAXI RANK VOORTREKKER STRE STREET, TURN TO ALLEN STREET TURN TO N11, BYPASS LADYSMITH, ESTO PIETERMARITZBURG DROP PASSENGER AT PINETOWN.	
12.14	TO DUNDEEFROM NEWCASTLE TAXI RANK INTO VOORTREKKER SRTEET, T N11, BYPASS DANHAUSER TO DUNDEE TAXI RANK AND RETURN. NO PICKIN FORWARD JOURNEY, NO PICKING UP OR DROPPING OFF EN ROUTE ON RE	NG UP EN ROUTE ON
12.15	TO LADYSMITH FROM NEWCASTLE TAXI RANK INTO VOORTREKKER STREE N11,TO LADYSMITH TAXI RANK AND RETURN WITH PASSENGER VIA SAME F ROUTE ON FORWARD JOURNEY, NO PICKING UP OR DROPING OFF EN ROU	ROUTE.NO PICKING UP EN
12.16	TO PIETERMARITZBURG FROM NEWCASTLE TAXI INTO VOORTREKKER STF STREET,TURN ALLEN STREET TAKE N11 BYPASS LADYSMITH,ESTCOURT TO MOOIRIVER,HOWICK TO PITERMARITZBURG AND RETURN WITH PASSENGE PICKING UP EN ROUTE ON FORWARD,JOURNEY,NO PICKING UP OR DROPP RETURN JOURNEY.	O N3 BYPASS ERS VIA SAME ROUTE.NO

		<b>transport</b> Department: Transport Province of KwaZulu-Nata	al	GAZETTE LGKZNG63-2017- MAR REGION: ALL
12.17	LEFT INT AGAIN PA INTO SEC ON THE S	O ALLEN STREET INTO N1 ASSING GREYLINGSTAD, T COND STREET THEN TO LO SAME ROUTE.NO PICKING	O VOORTREKKER STREET, TURN LEF 1 R23 VOLKRUS UNTIL PIENAAR STRE URN RIGHT INTO R51 PASSING BALFC DNG DISTANCE TAXI AT MODEL TRANS UP EN ROUTE ON FORWARD JOURNE EN ROUTE ON RETURN JOURNEY.	ET, THEN LEFT INTO R23 DUR NIGEL UP TO SPRINGS SFER CENTRE AND RETURN
12.18	FROM N TO ALLEI STREET, GREYLIN ANDERS	N STREET, TURN LEFT TO N TURN LEFTTO N11 TO R23 IGSTRAD, BALFOUR, TURN I	N VOORTREKKER STREET,LEFT TO KI N11 TO R23 UNTIL PIENAAR STREET,TI UNTIL PIENAAR STREET IN VOLKRUS RIGHT INTO N3,TURN INTO M2,OFF TO C STREET,TURN RIGHT TO DEVILLIERS K.	URN LEFT TO ALLEN T TURN LEFT INTO R23,PASS HARROW,INTO
	INTO CO		DEVILLIERS STREET,TURN LEFT HARR N LEFT INTO SIMMOND STREET,INTO VCASTLE.	
12.19	FROM NE STREET, R34,TURI TURN RIG	RIGHT INTO ALLEN STREE N LEFT AT BLOOD RIVER T	N VOORTREKKER STREET,TURN LEFT T,TURN LEFT INTO N11,TURN RIGHT T O R34 TOWARDS STILL WATER CONTI AD UNTIL INTO ULUNDI TURN OFF PRO ME ROUTE.	O JOIN P483,TURN RIGHT INUE TOWARDS VRYHEID AND

			<b>transport</b> Department: Transport <b>Province of KwaZulu</b>	-Natal			GAZETTE LGKZNG63-2017- MAR REGION: ALL
1)	Ар	plication N	lumber: APP0086281		2)	Gazette Number: LG	KZNG63-2017-MAR
3)	ID I Ass	plicant: DN NO. 56082 sociation: SOCIATIO	00890080 UPPER HLABISA TAX	(I OWNERS	4)	Applicant Address: PO BOX 91 HLABISA 3937	
5)		Existing Licence Holder: NOT APPLICABLE ID NO. NOT APPLICABLE			6)	Existing Licence Hol NOT APPLICABLE	der Address:
7)	Тур	pe of appli	cation: NEW OPERAT	ING LICENCE	8)	Operating Licence N	umber: NOTAVAILABLE
9)	Veł	hicle Type	: MINIBUS		10)	1 X 14 (SEATED) + 0	(STANDING)
11)	Reg	gion: UMK	HANYAKUDE				
12.1		FROM HL/	TAXI RANK TO MTUB/ ABISA TAXI RANK TUI SS HIGH WAY TO THE	RN RIGHT TO R618 F			ND TURN RIGHT ON TO
12.2		FROM HL/ AT NKODI DROP THI TURN RIG	BE, TURN RIGHT ON E PASSENGERS THE	TO N2, PROCEED S N PROCEED WITH P DCEED TURN TO TUI	TRAIGH 517 AN		
12.3		FROM HL/ N2 PROCE PROCEEL AND TURI PROCEEL RETURN. 3.2 FROM FROM HL/ RIGHT ON MTHUNZII AND TURI	EED STRAIGHT AND T TURN LEFT ON TO UN NRIGHT ON TO WAR STRAIGHT TO JOIN HLABISA TO DURBAI ABISA TO DURBAN TU I TO N2. PROCEED AI NI FILLING STATION,	FURN LEFT ON TÓ M JMGENI ROAD, PRO WICK AVENUE, PRO UMGENI ROAD TO A N JRN RIGHT ON TO R ND TURN RIGHT AND JO TURN RIGHT AND JO	14. PRO CEED A CEED A TAXI F R618. PF R102, F DIN N2	CEED AND TURN RIG AND TURN RIGHT ON AND TURN RIGHT ON RANK AT DURBAN STA ROCEED AND NKOBID PROCEED STRAIGHT A FREEWAY AT MTHUN	ATION, LOAD AND
12.4		FROM HL	TO NONGOMA ABISA TO NONGOMA AD AND RETURN.	TURN LEFT ON TO I	P235? 2	PROCEED STRAIGH	T TO NONGOMA TAXI

			<b>transport</b> Department: Transport Province of KwaZulu-Natal			GAZETTE LGKZNG63-2017- MAR REGION: ALL
1)	Ар	plication N	lumber: APP0086290	2)	Gazette Number: LG	KZNG63-2017-MAR
3)	ĪD	<b>NO</b> . 79092	E GUMEDE 55622081 ESTCOURT DISTRICT TAXI ASSOCIATION	4)	Applicant Address: P.O BOX 168 ESTCOURT KWAZULU-NATAL 3310	
5)	5) Existing Licence Holder: NOT APPLICABLE ID NO. NOT APPLICABLE			6)	Existing Licence Hol NOT APPLICABLE	der Address:
7)	Ту	pe of appli	cation: NEW OPERATING LICENCE	8)	Operating Licence N	umber: NOTAVAILABLE
9)	Ve	hicle Type	: MINIBUS	10)	1 X 13 (SEATED) + 0	(STANDING)
11)	Re	gion: UTH	UKELA			
12.1		CORNFIE	LDS TO ESCOURT.			
		ALTERNA	TIVE ROUTE.			
		LORNE ST ALEXAND	PROVED TAXI RANK IN CORNFIELDS ALON TREET, INTO HARDING STREET, INTO ALE RA STREET AND RETURN ALONG THE FO TION NUMBER 5, PICKING UP AND SETTIN	XAND RWAF	RA STREET TO APPR D ROUTE IN REVERS	OVED TAXI RANK IN
		ALTERNA	TIVE ROUTE.			
	<ul> <li>FROM APPROVED TAXI RANK IN FRERE, TURN RIGHT INTO R103, INTO LORNE STREET, INTO HARDI STREET, TURN INTO ALEXANDRA STREET INTO APPROVED TAXI RANK IN ALEXANDRA STREET AND RETURN ALONG FORWARD ROUTE IN REVERSE.</li> <li>SETTING DOWN AND PICKING UP PASSENGERS.</li> <li>1.BACON FACTORY ROAD R103 INTO CONNOR STREET INTO ALEXANDRA STREET INTO TAXI RANK.</li> <li>2.NARROWTEX INTO LOSKOP ROAD.</li> <li>3.MASONITE INTO BROMCLIFFE ROAD.</li> <li>4.MASONITE INTO BANK ROAD.</li> <li>5.MOSAIC INTO BANK ROAD.</li> </ul>					
12.2						ET, INTO ALEXANDRA

			<b>transport</b> Department: Transport <b>Province of KwaZulu-Natal</b>		GAZETTE LGKZNG63-2017- MAR REGION: ALL
1)	Ар	plication N	lumber: APP0084935	2)	Gazette Number: LGKZNG63-2017-MAR
3)	ID I	<b>NO</b> . 74091	G HLATSHWAYO 75437082 BERGVILLE TAXI ASSOCIATION	4)	Applicant Address: P O BOX 397 BERGVILLE KWAZULU-NATAL 3350
5)		isting Lice NO. 55011	nce Holder: DM HLATSHWAYO 85209089	6)	Existing Licence Holder Address: 208/212 JEPPE & VONWEILIG STREET VON WEILIG JOHANNESBURG KWA-ZULU NATAL 2001
7)	Ту	pe of appli	cation: NORMAL TRANSFER	8)	Operating Licence Number: LKNKZN017901
9)	Vel	hicle Type	NOT AVAILABLE	10)	1 X 15 (SEATED) + 0 (STANDING)
11)	Re	gion: UTH	JKELA		
12.1	12.1 Route 4 - DUKUZA TO BERGVILLE From Dukuza Taxi Rank, turn left to D1377, turn right to P288, turn left to D1375, turn right to P304, turn left Kingsway, turn right to Tatham Road, left to West Street, left to Bergville Taxi Rank and return.				
12.2	2	CHARTER	SERVICE		
			RGVILLE TAXI RANK TO POINTS WITH IP OR SETTING DOWN OF PASSENGE		ROVINCE OF KWAZULU-NATAL ONLY. NO DUTE.

		<b>transport</b> Department: Transport <b>Province of KwaZulu-Natal</b>			GAZETTE LGKZNG63-2017- MAR REGION: ALL	
1)	Application	Number: APP0085974	2)	Gazette Number: LG	KZNG63-2017-MAR	
3)	Applicant: K ID NO. 42032	HURRISEE 255120087 : COPSVILLE ALLANDALE TAXI	4)	Applicant Address: 4 REDRUT RD ALLANDALE 3201		
5)	Existing Lice ID NO. 63070	ence Holder: D SINGH 070164085	6)	Existing Licence Ho 41 GARNET CRESCE COPESVILLE, PIETE KWAZULU NATAL KWA-ZULU NATAL 3201	ENT	
7)	Type of appl	ication: NORMAL TRANSFER	8)	Operating Licence N	umber: LKNKZN0116526	
9)			10)	1 X 14 (SEATED) + 0	(STANDING)	
11)	· · · · ·	GUNGUNDLOVU				
12.1	TAXI ASS	ILLE ALLANDALE SOCIATION E TO CITY SQUARE (VIA ORIENT HEIGHTS	)			
	ROUTE 1					
	FROM (O Via: Har Satinspar TO (Desti OUTBOU FROM (O Via: Old Manuel, E Satinspar TO (Desti ALTERNA INBOUNE FROM (O Via: Har	<ul> <li>(FORWARD)</li> <li>rigin): Haniville Terminus (KPR0150)</li> <li>niville, Copesville, Lazarus, Triumph, Alabaster, Amethyst, Copesville, Greytown, Aquarius, Bination): Freedom Square Terminal No.2 – Off</li> <li>ND (RETURN)</li> <li>rigin) Freedom Square Terminal No. 2 – Off (Imarket, Murphy, Church, Greytown, Old Grey</li> <li>Brixham, Aquarius, Greytown, Copesville, Amethyst, Alabaster, Triumph, Lazarus, Cope</li> <li>nation): Haniville Terminus (KPR0150)</li> <li>ATIVE ROUTE</li> <li>(FORWARD)</li> <li>rigin): Haniville Terminus (KPR0150)</li> <li>niville, Copesville, Lazarus, Alabaster, Amethyst, Alabaster, Pive</li> </ul>	rixham Church town, I hyst, esville,	, Manuel, Khan, Old Gr h (KPC0001) (Kan, Haniville nspar,		
	TO (Destination): Freedom Square Terminal No. 2 – Off Church (KPC0001) OUTBOUND (RETURN) FROM (Origin): Freedom Square Terminal No.2 – Off Church (KPC0001) Via: Old Market, Longmarket, Murphy, Church, Greytown, Old, Greytown, Allandale, Plymouth, Brixham, Aquarius, Greytown, Copesville, Amethyst, Satinspar, Amethyst, Alabaster, Triumph, Lazarus, Copesville, Haniville TO (Destination): Haniville Terminus (KP0150)					
12.2	ROUTE 2	COPSVILLE TO CITY SQUARE				
	From Cop to City Sq	esville, Greytown, Aquarius, Brixham, Manuel, uare.	Khan	Road, old Greytown, G	reytown Road, into church,	
	Return as	above.				

			transport Department: Transport Province of KwaZulu-Natal			GAZETTE LGKZNG63-2017- MAR REGION: ALL
1)	Applic	ation N	umber: APP0086053	2)	Gazette Number: LG	KZNG63-2017-MAR
3)	ID NO	. 72022	) NCWABA 55560083 PIESANG RIVER TRANSPORT SERVICES	4)	Applicant Address: 1605 NATALIA COUR STANGER 4001	RTS
5)	Existing Licence Holder: SI CELE 0728819965 ID NO. 5212105397083		6)	Existing Licence Hol C 57 INANDA NEWTOWN DURBAN KWAZULU NATAL KWA-ZULU NATAL 4310		
7)	Туре о	of appli	cation: NORMAL TRANSFER	8)	Operating Licence N	umber: LKNKZN0149647
9)	Vehic	le Type:	NOT AVAILABLE	10)	1 X 15 (SEATED) + 0	(STANDING)
11)	Regio	n: GRE	ATER NORTH			
12.1	1.	UMDLC	TI TO DURBAN			
	on- Lig Ave For	ramp M hthouse enue, rig rt Road,	oved Rank on M27 (previously Road 96) at Ca 4 South, left M4 South Umhlanga Rocks Drive Road on-ramp M4 South to Durban, right Oro ht Alice Street, right Grey Street, Prince Edwa left M4, hence along the same way in the rev	e, Ligh dinanc ard Sti	thouse Road, left Tanna e Road, becoming Leop eet Taxi Rank and retu	oold Street, right Warwick
12.2	2. \	WATER	LOO TO DURBAN			
	<ul> <li>a) From an approved Rank in Crocodile Road, Bat Road, Woodpecker Road, Stifanot Road 20214, Python Woodpecker Road to Road M27, M24 off ramp south along M4, into Stanger Street, right into Ordinance Ro into Leopold Street, right into Alice Street, right into Grey Street, left into Prince Edward Street Taxi rank.</li> <li>b) From approved taxi rank Mdeni Road, Crocodile Road to Road 20250, Lovisa Road, Road 20214, Stifang Road, Road 20114, Lilly Road 20113; Lemon Road 2028, Crocodile Road, Plum Street 20108, on M27 to M ramp South along M4 to -</li> </ul>					ght into Ordinance Road, d Street Taxi rank. d, Road 20214, Stifanot
	First Alternative Umhlanga Rocks off-ramp, left Umhlanga Rocks Drive, becoming Lighthouse Road, Tannager Way, Lagoon Drive, Lighthouse Road M4 South.					
	Second Alternative M4 off-ramp to La Lucia Mall, left into Link Road, left Armstrong Avenue, and turn around at the Taxi Rank on Armstrong Avenue, right Link Road, right Rodge Road to M4 on-ramp along M4 into Stanger Street, right Ordinance Road, into Leopold Street, right into Warwick Avenue, right Alice Street, right Grey Street, left into Prince Alfred Street Taxi Rank Return Route: From Prince Edward Street, left into Field Street, right into Old Fort Road, left into Stanger Street into M4 and					
			ong the alternatives set out above in reverse.		i or road, ieit into Stal	

		<b>transport</b> Department: Transport Province of KwaZulu-Natal		GAZETTE LGKZNG63-2017- MAR REGION: ALL
12.3	3. WATEF	RLOO TO VERULAM		
			dile Road, Bat Road, Woodpecker Road 7 to the taxi rank in Ireland Street and re	
		Road, Plum Street 20108, on M	ad, Crocodile Road, to Road 20250, Roa 27 along M27 to the taxi rank in Ireland S	
		of the routes as set out in parag	raphs (a) and (b) along M27, to Lotus Ro ki Rank and returnalong the same route.	
	Second A Ireland Ta		, Waterloo MPA Waybridge, M27 to Wat	erloo.
12.4	(a)From a Road, Wo	odpecker Road to M27 to M4 on	ile Road, Bat Road, Woodpecker Road, ramp South to R79 Ottawa R102 to Pho ank and return along the same route.	
	Road 201	14, Lilly Road 20113, Lemon Ro	l, Crocodile Road, to Road 2026, Lovisa ad 2028, Crocodile Road, Plum Street of oceed along Phoenix P1929 taxi rank ar	n M27 to M4 on ramp South to
12.5	From Ran		ft into Ithendele Drive into Nyala Road, I ank and return along the same route.	eft into Sibisi Road, right
12.6	From Ran Umngeni	NG TO DURBAN k Road 108466 (new road) left [ Road, Soldiers Way to Soldiers \ v Road Rank.	Dalmeny Road, left Ntuzuma Access Roa Nay Taxi Rank, right into Field Street, lei	ad becoming Road 102 ft into Leopold Street to
	right along	N2 to N2 off ramp with Inanda	Dalmeny Road, left Ntuzuma Access Roa Road, left M21 Inanda Road through Spr pold Street Warwick Avenue to Centena	ingfield Park, right North Coast
	(NO PICK	ING UP OF PASSENGERS ALC	ONG UMNGENI ROAD)	
	right N2 a	long N2 to its off rampwith M21 a liers Way Taxi Rank, right into F	Dalmeny Road left Ntuzuma Access Roa and Umngeni left M19, into Umngeni M19 ield Street, left into Leopold Street, Warv	9 Connaught Bridge, Umngeni
	(NO PICK	ING UP OF PASSENGERS ALC	DNG UMNGENI ROAD).	

		<b>transport</b> Department: Transport Province of KwaZulu-Natal		GAZETTE LGKZNG63-2017- MAR REGION: ALL
1)	Application I	Number: APP0086230	2)	Gazette Number: LGKZNG63-2017-MAR
3)	Applicant: NI ID NO. 75102 Association: ASSOCIATIO	45436085 NTUZUMA A&B TAXI OWNERS	4)	Applicant Address: PO BOX41537 ROSSBURG 4072
5)	Existing Lice ID NO. 62060	ence Holder: D S MAGWAZA 35971081	6)	Existing Licence Holder Address: P O BOX 229 MAPUMULO KWAZULU NATAL KWA-ZULU NATAL 4470
7)	Type of appl	ication: NORMAL TRANSFER	8)	Operating Licence Number: LKNKZN0147054
9)		NOT AVAILABLE	10)	1 X 15 (SEATED) + 0 (STANDING)
11)	Region: GRE	ATER NORTH		
	1.1. FROM AND RET ROAD, LE INTO MAL TAXI STO TURNING INTO MQI ROAD, RI CASTLEH ROAD (M: 1.3. FROM LEFT INTO MQHAWE RIGHT INT INTO KHW MPANGEI ALTERNA 1.4. FROM INTO INAI RIGHT INT STREET OR 1.5. RIGH	URN, TURNING LEFT INTO MQHAWE ROAD EFT INTO MQHAWE ROAD, RIGHT INTO MN ANDELA ROAD, INTO INANDA ROAD (M21) P ON INGCEBO DRIVE, ALONG INCGEBO D LEFT INTO MQHAWE ROAD, LEFT INTO E HAWE ROAD, LEFT INTO INGCEBO DRIVE I GHT INTO BHEJANE ROAD, RIGHT MPISI R ILL DRIVE, LEFT INTO HILLDALE DRIVE, RI 21). M NTINI TAXI STOP ON INGCEBO DRIVE TO D MQHAWE ROAD, LEFT INTO EGUGWINI S ROAD, LEFT INTO INGCEBO DRIVE, LEFT TO ZAZI ROAD, INTO PHEPHENS ROAD, LE VZI ROAD, RIGHT INTO MALANDELA ROAD, LE ROAD, RIGHT INTO MALANDELA ROAD, TIVE ROUTE : M ANY OF THE ABOVE ROUTES WITHIN NT NDA HIGHWAY, INTO INANDA ROAD (M21), TO QUEEN STREET, RIGHT INTO FIELD ST	), LEF CAKA ). DRIVE GUGW LEFT I COAD, IGHT I COAD, IGHT I STREE INTO EFT IN GHT IN INTO UZUM INTO REET	NTO BRIARDALE DRIVE, RIGHT INTO INANDA ZUMA BUS DEPOT AND RETURN, TURNING ET, RIGHT INTO MPALA ROAD, RIGHT INTO NKASA ROAD, RIGHT INTO KHWEZI ROAD, TO SIGODI ROAD, LEFT INTO ZAZI ROAD, LEFT ITO PHINDAGEWE ROAD, LEFT INTO INANADA ROAD (M21). IA A & B, INTO INANDA ROAD (M21) ALONG M21 UMGENI ROAD (R102), INTO SOLDIERS WAY, AND PROCEED TO RANK 251 ON FIELD CK AVENUE AND PROCEED TO RANK 251 IN
	ROUTE 1: 1.1. FROM AND RET ROAD, LE	/I NTINI TAXI STOP ON INGECEBO DRIVE, / URN, TURNING LEFT INTO MQHAWE ROAL	), LEF CAKA	G INGECOB DRIVE TO INTUZUMA BUS DEPORT T INTO EGUGWINI STREET, RIGHT INTO MPALA ROAD, LEFT INTO MPANGELE ROAD, RIGHT
	AND RET MPALA R INTO MPA LEFT INT	URN , TURNING LEFT INTO MQHAWE ROA OAD, RIGHT INTO MQHAWE ROAD, LEFT II ANGELE ROAD, RIGHT INTO BHEJANE ROA	D, LEF NTO IN ND, RI(	INCGEBO DRIVE TO NTUZUMA BUSSDEPOT T INTO EGUGWINI STREET, RIGHT INTO IGCEBO DRIVE LEFT INTO NKASA ROAD, LEFT GHT MPISI ROAD, LEFT INTO NTUZUMA MAIN, VE, RIGHT INTO BRIARDALE DRIVE, RIGHT

		<b>transport</b> Department: Transport Province of KwaZulu-Natal		GAZETTE LGKZNG63-2017- MAR REGION: ALL
	LEFT INT MQHAWE RIGHT IN INTO KHV	D MQHAWE ROAD, LEFT INTO EQ ROAD, LEFT INTO INGCEBO DR FO ZAZI ROAD, INTO PHEPHENS VEZI ROAD, RIGHT INTO NKASA	DRIVE TO NTUZUMA BUS DEPOT AN GUGWINI STREET, RIGHT INTO MPAL IVE, LEFT INTO NKASA ROAD, RIGHT ROAD, LEFT INTO SIGODI ROAD, LE ROAD, RIGHT INTO PHINDAGEWE RO LA ROAD, INTO INANADA ROAD (M2 <sup>-</sup>	A ROAD, RÍGHT INTO INTO KHWEZI ROAD, FT INTO ZAZI ROAD, LEFT DAD, LEFT INTO
	ALTERNA	TIVE ROUTE :		
	INTO INA	NDA HIGHWAY, INTO INANDA RC	VITHIN NTUZUMA A & B, INTO INAND, AD (M21), INTO UMGENI ROAD (R102 FIELD STREET AND PROCEED TO R	2), INTO SOLÓIERS WAY,
	1.5. RIGH	T INTO LEOPOLD STREET, RIGH ( AVENUE {WARWICK AVENUE/C	T INTO WARWICK AVENUE AND PRO DD DUTCH ROAD TAXI RANK}	CEED TO RANK 251 IN
12.2	-	TO NTUZUMA A & B: RETURN R		
			FIELD STREET, INTO ALBERT STREE NTO SEACOW LAKE ROAD, INTO IN/	
	OR			
	OFF-RAM LEFT INT EXPRESS MPANGEI AND RET	P FROM THE N2 TO M21, LEFT IN D NEWLANDS WEST DRIVE, RIGI WAY (NTUZUMA MAIN), RIGHT II LE ROAD, RIGHT INTO NKASA RO	ROAD, INTO NEW UMGENI ROAD (M ITO INANDA ROAD (M21) ALONG M2 IT INTO CASTLEHILL DRIVE, LEFT IN NTO MPISI ROAD, LEFT INTO BHEJAN DAD, LEFT INTO INGCEBO DRIVE ANI THE BUS DEPOT AND RETURN ALO NEXURE IN REVERSE.	1 IÑTO INANDA HIGHWAY, ITO NEWLANDS NE ROAD, LEFT INTO D PROCEED TO KWANTINI
	OR			
		I RANK 251 IN WARWICK AVENU CEED AS PER 2.2 OR 2.1 TO NTU	E, RIGHT INTO ALICE STREET, LEFT IZUMA.	INTO ALBERT STREET
	NB: ALL F	ESTRICTION IMPOSED DURING	PROVISIONAL REGISTRATION STILL	APPLY.

	<b>transport</b> Department:         Transport         Province of KwaZulu-Natal	GAZETTE LGKZNG63-2017- MAR REGION: ALL
12.3	ROUTE 0 CONDITIONS / RESTRICTIONS:	
	1.PASSENGERS MAY BE PICKED UP AND/OR SET DOWN ONLY AT DESIGNATI TAXI RANK OR TAXI STOP, WHICH SHALL EXCLUDE BUS STOPS.	ED
	2.RESTRICTION AND CONDITIONS IMPOSED BY THE TAXI APPEAL TRADITIONAL ON 04/02/2000 TO REMAIN IN FORCE.	
	3. THE HOLDER IS RESTRICTED FROM PICKING UP OR SETTING DOWN SHELENE AND THE SCHOOL, EITHER WAY.	
	4.ON THE FORWARD LEG TO DURBAN THE HOLDER IS RESTRICTED FROM PICKING UP PASSENGERS FROM LEAVING MALANDELA ROAD - OR NTUZUMA MAIN ROAD UNTIL REACHING THE DURBAN TAXI RANK.	
	5.ON THE RETURN JOURNEY TO NTUZUMA THE HOLDER IS RESTRICTED FRO SETTING DOWN PASSENGERS UNTIL REACHING MALANDELA ROAD OR NTUZUMA MAIN ROAD, REPECTIVELY.	ОМ
	6.ENTRY OR RANKING ON PRIVATE PROPERTY IS NOT PERMITTED WITHOUT WRITTEN PERMISSION OF THE LANDLORD, A COPY OF WHICH MUST BE SUPPLIED TO THE BOARD.	
	7.WITHOUT HAVING ENTERED INTO AN AGREEMENT WITH OTHER OPERATO ON A COMMON ROUTE, AS CONTEMPLATED BY SECTION 88(2)(B) OF ACT 22 OF 2000, THE PICKING UP OR SETTING DOWN OF PASSENGERS ON SUCH ROUTE IS NOT PERMITTED. A COPY OF SUCH AGREEMENT MUST BE SUPPLIED TO THE BOARD.	RS
	8.AT RANKS, WHETHER ON – STREET OR OFF – STREET, ONLY THE TAXIS THAT CAN BE ACCOMODATED IN THE DEMARCATED AREA MAY OCCUPY TH RANK, EXCESS VEHICLES MUST HOLD ELSEWHERE AT DESIGNATED HOLDING AREAS.	ΙE
	9. RANK PERMITS OR LETTERS OF AUTHORITY MUST BE PRODUCED IN RESPECT OF ALL RANKS IN MUNICIPAL AREAS, IN PARTICULAR MAJOR TOWNS AND CITIES AND IN PARTICULAR INTER-PROVINCIAL DESTINATIONS.	
	10.THE ALLOCATION OF ANY ROUTE OR PORTION OF A ROUTE IS SUBJECT TO THE CONDITION THAT IT HAS BEEN APPROVED AND ALLOCATED IN GOOD FAITH AND THAT SUCH ROUTE WILL BE INVALID SHOULD IT TRANSPIRE THAT THE ROUTE OR PORTION THEREOF WILL, OR HAS CAUSED CONFLICT DUE TO IT HAVING BEEN APPROVED BASED ON INCORRECT OR FALSE INFORMATION SUPPLIED TO THE BOARD OR AS A RESULT OF AN ERROR. IN SUCH INSTANCE THE OPERATING LICENCE MUST BE RETURNED TO THE BOARD FOR CORRECTION.	
	11.THE VEHICLE MUST BE COVERED BY MOTOR VEHICLE INSURANCE AS WELL AS PERSONAL LIABILITY INSURANCE.	

			<b>transport</b> Department: Transport Province of KwaZulu-Natal		GAZETTE LGKZNG63-2017- MAR REGION: ALL
1)	Ар	plication N	Number: APP0085973	2)	Gazette Number: LGKZNG63-2017-MAR
3)	ID As	NO. 42032	COPSVILLE ALLANDALE TAXI	4)	Applicant Address: 4 REDRUT RD ALLANDALE 3201
5)		isting Lice NO. 63070	ence Holder: D SINGH 70164085	6)	Existing Licence Holder Address: 41 GARNET CRESCENT COPESVILLE, PIETERMARITZBURG KWAZULU NATAL KWA-ZULU NATAL 3201
7)	Ту	pe of appli	ication: NORMAL TRANSFER	8)	<b>Operating Licence Number:</b> LGKZN0403001059
9)	Ve	hicle Type	: MINIBUS	10)	1 X 15 (SEATED) + 0 (STANDING)
11)	Re	gion: UMG	GUNGUNDLOVU		
12.1		COPSVILI	LE TO CITY SQUARE.		
		GREYTO	PESVILLE, GREYTOWN, AQUARIUS, WN ROAD, INTO CHURCH, TO CITY S( AS ABOVE.		MANUEL, KHAN ROAD, OLD GREYTOWN,
12.2	2	HANVILLE	TO CITY SQUARE (VIA ORIENT HEI	GHTS)	
		ALABAST MANUEL,	ER, AMETHYST, SATINSPAR, AÌNETH'	YSŤ, COPE	ANIVILLE, COPESVILLE, LAZARUS, TRIUMPH, SVILLE, GREYTOWN, AQUARIUS, BRIXHAM, TO FREEDOM SQUARE TERMINAL NO.2 – OFF
		MURPHY, COPESVI	CHURCH, GREYTOWN, OLD GREYTO	OWN, KHAN IYST, ALAB	– OFF CHURCH (KPC0001)VIA OLD MARKET, I, MANUEL, BRIXHAM, AQUARIUS, GREYTOWN, ASTER, TRIUMPH, LAZARUS, COPESVILLE,
		ALTERNA	TIVE ROUTE		
		AMETHYS ALLANDA	ST, SATINSPAR, AMETHYST, CÒPESV	'ILLÉ, GREY	NIVILLE, COPESVILLE, LAZARUS, ALABASTER, TOWN, AQUARIUS, BRIXHAM, PLYMOUTH, FREEDOM SQUARE TERMINAL NO. 2 – OFF
		LONGMA AQUARIU	RKET, MURPHY, CHURCH, GREYTOW	/N, OLD, GR IYST, SATIN	OFF CHURCH (KPC0001) VIA OLD MARKET, REYTOWN, ALLANDALE, PLYMOUTH, BRIXHAM, ISPAR, AMETHYST, ALABASTER, TRIUMPH, NUS (KP0150).

			<b>transport</b> Department: Transport Province of KwaZulu-Natal		GAZETTE LGKZNG63-2017- MAR REGION: ALL
1)		-	Number: APP0085994	2)	Gazette Number: LGKZNG63-2017-MAR
3)	ID As	plicant: M NO. 65062 sociation: SOCIATIO	256126087 KWA-MASHU TAXI OWNERS	4)	Applicant Address: L454 MTHUNGULU ROAD KWAMASHU KWAZULU NATAL 4360
5)		isting Lice NO. 57072	ence Holder: ABEGAIL N SLABBERT 230716081	6)	Existing Licence Holder Address: 290 EARLSFIELD DRIVE NEWLANDS WEST 4037
7)	Ту	pe of appl	ication: NORMAL TRANSFER	8)	<b>Operating Licence Number:</b> LGKZN1403000910
9)	Ve	hicle Type	: MINIBUS	10)	1 X 15 (SEATED) + 0 (STANDING)
11)	Re	gion: GRE	ATER NORTH		
12.1		INWARD . TAXI STO		OAD)	CATO MANOR TO DURBAN (VICTORIA STREET
		BELLAIR ROAD, LE INTO AN ( ROAD SO STREET F	ROAD, RIGHT INTO JAN SMUTS HIGHWAY, FT INTO AN ONRAMP TO THE WESTERN F OFF-RAMP T BEREA ROAD NORTH, RIGHT	LEFT REEV INTO EET L	ROAD, RIGHT INTO WIGGINS ROAD, LEFT INTO INTO BRICKFIELD ROAD, LEFT INTO RANDLES VAY (N3), EASTBOUND, ALONG THE N3, LEFT BOTANIC GARDENS ROAD, LEFT INTO BEREA EFT INTO FIELD STREET LEFT INTO QUEENS POINT ON VICTORIA STREET OPPOSITE
	ALTERNATIVE - ROUTE FROM RANK NO.70 ON DUNBAR ROAD ALONG DUNBAR ROAD, LEFT INTO BOOTH ROAD INTO FRANCOIS ROAD, LEFT INTO UMBILO ROAD [RIGHT INTO BEREA ROAD INTO WEST STREET OR IN GALE STREET, RIGHT INTO MOORE ROAD, LEFT INTO WARWICK AVENUE {ALONG WARWICK AVEN LEFT INTO CANONGATE ROAD AND PROCEED TO CANONGATE SOUTH TAXI RANK} OR {RIGHT INT WEST STREET}] - LEFT INTO FIELD STREET, LEFT INTO QUEEN STREET, RIGHT INTO VICTORIA ST TO THE END POINT ON VICTORIA STREET OPPOSITE SOLDIERS WAY BUS RANK.			BEREA ROAD INTO WEST STREET OR INTO ARWICK AVENUE {ALONG WARWICK AVENUE, NGATE SOUTH TAXI RANK} OR {RIGHT INTO QUEEN STREET, RIGHT INTO VICTORIA STREET	
		RESTRIC	TED FROM PICKING UP ALONG BEREA RO	AD SC	OUTH AND WEST STREET
12.2		FROM KW	VAMASHU SECTIONS C,D,& B,K & J AND L &	& М ТС	) DURBAN
		2.1 C, D &	B:		
		ROAD, LE INTO WES DUTCH R	STERN FREEWAY (N3) ALONG WESTERN F	ROA	SIPINGO ROAD, LEFT INTO AMANZIMTOTI D, INTO INANDA HIGHWAY, RIGHT INTO N2, VAY (N3), LEFT TO BEREA ROAD NORTH, OLD T, LEFT INTO COMMERCIAL, LEFT INTO FIELD
		ALTERNA	TIVELY.		
		FROM CC FREEWA	DMMERCIAL ROAD, RIGHT GARDNER STRE Y.	ET, R	IGHT INTO PINE STREET INTO WESTERN
		ALTERNA	TIVELY.		
		MALANDE	ELA ROAD, M25, N2, INTO WESTERN FREE	WAY (	N3).
		2.2 K & J			
		ROAD, LE UNDLONI INTO N2 I BEREA R	EFT INTO MCAKA ROAD, LEFT INTO MKHIW DLO ROAD, RIGHT INTO MALANDELA ROAE NTO WESTERN FREEWAY (N3) EAST BOUI	ANE F D, INAI ND, AL CE STF	NDA ROAD, INTO INDANDA HIGHWAY, RIGHT LONG TO WESTERN FREEWAY (N3), LEFT TO REET, RIGHT INTO GREY STREET, LEFT INTO

	<b>transport</b> Department:         Transport         Province of KwaZulu-Natal	GAZETTE LGKZNG63-2017- MAR REGION: ALL
	ALTERNATIVELY	
	FROM COMMERCIAL ROAD, RIGHT INTO GARDNER STREET, RIGHT INTO PINE FREEWAY.	E STREET TO WESTERN
	ALTERNATIVELY.	
	MALANDELA ROAD, M25, N2, INTO WESTERN FREEWAY (N3).	
	2.3. L & M:	
	BHEJANE ROAD, RIGHT INTO HLOBANE ROAD, LEFT INTO LUTHULI ROAD, RIG LEFT INTO NTOMBELA ROAD, RIGHT INTO MALANDELA ROAD, INTO INANDA F HIGHWAY, RIGHT INTO N2 WESTERN FREEWAY (N3) EAST BOUND, ALONG TO (N3), LEFT TO BEREA ROAD, INTO OLD DUTCH ROAD, ALICE STREET, RIGHT I INTO COMMERCIAL, LEFT INTO FIELD STREET, TO SOLDIER'S WAY TAXI RANI	ROAD, INTO INANDA D WESTERN FREEWAY NTO GREY STREET, LEFT
	ALTERNATIVELY.	
	FROM COMMERCIAL ROAD, RIGHT INTO GARDNER STREET, RIGHT INTO PINE FREEWAY.	E STREET TO WESTERN
	ALTERNATIVELY.	
	MALANDELA ROAD, M25, N2, INTO WESTERN FREEWAY (N3).	
	ALTERNATIVELY.	
	NYALA ROAD, LEFT INTO PHITHI, INTO MDONI ROAD, NYALA, INTO MBONDWE ROAD, INTO MKHWANAZI ROAD, LEFT INTO MAKHATHINI ROAD, LEFT INTO M INTO NTOMBELA ROAD INTO INANDA ROAD, INTOINANDA HIGHWAY, RIGHT II FREEWAY (N3) EAST BOUND, ALONG TO WESTERN FREEWAY (N3), LEFT TO I INTO OLD DUTCH ROAD, ALICE STREET, RIGHT INTO GREY STREET, LEFT IN INTO FIELD STREET, TO SOLDIER'S WAY TAXI RANK.	LANGENI ROAD, LEFT NTO N2 INTO WESTERN BEREA ROAD NORTH,
	ALTERNATIVELY.	
	FROM COMMERCIAL ROAD, RIGHT INTO GARDNER STREET, RIGHT INTO PINE FREEWAY.	E STREET TO WESTERN
	ALTERNATIVELY.	
	MALANDELA ROAD, M25, N2 INTO WESTERN FREEWAY (N3).	
12.3	KWA-MASHU TAXI RANK TO POINT.	
	INWARDS: FROM KWA-MASHU TAXI RANK INTO MALANDELA ROAD, INTO M25 ROAD, INTO UMGENI ROAD, LEFT INTO ARGYLE ROAD, RIGHT INTO BRICKHIL ROAD, DIRECT AND RETURN.	
	OUTWARDS: FROM POINT ROAD, RIGHT INTO BAY TERRACE ROAD, RIGHT IN INTO ARGYLE ROAD, INTO UMGENI ROAD, INTO M25, LEFT INTO MALANDELA TAXI RANK.	

~		24	transport			CAZETTE
Ż			Department:			GAZETTE LGKZNG63-2017-
4	AND IN COLUMN		Transport Province of KwaZulu-Natal			MAR REGION: ALL
1)	٨٣	nligation	Jumbor: APP0086024	2)	Gazette Number: LG	
	-	•	Number: APP0086034	2)		KZNG03-2017-WAR
3)	ΙD	plicant: TS NO. 66082 sociation:		4)	Applicant Address: PO BOX663 IXOPO 3276	
5)		isting Lice NO. 70031	nce Holder: TC NYATHI 40619088	6)	Existing Licence Hol BB 1237 UMLAZI PO UMLAZI KZN KWA-ZULU NATAL 4031	der Address:
7)	Ту	pe of appli	ication: NORMAL TRANSFER	8)	Operating Licence N LGKZN0503000349	umber:
9)	Ve	hicle Type	: MINIBUS	10)	1 X 15 (SEATED) + 0	(STANDING)
11)	Re	gion: SISC	DNKE			
12.1	I2.1 HIGHFLATS TO HLOKOZI FROM HIGHFLATS TAXI RANK INTO R612, TURN INTO AND ALONG P73 TO HLOKOZI TAXI RANK AND RETURN ALONG THE SAME ROUTE.					
12.2		AND PRO	GHFLATS TAXI RANK, TURN LEFT INTO R6 CEED TO DURBAN, ENTERING DURBAN AI DRE ROAD AND PROCEED TO RANK 100A FOLLOWS:	LONG	THE (M4) SOUTHERN	FREEWAY, TURN LEFT
			DNEY ROAD TAXI RANK, RIGHT INTO CAN REET AND PROCEED AS PER ROUTE 1 IN <sup>-</sup>			
		INTO WAF	ROUTE ROUTE 1 UP TO M4 THEN: LEFT INTO SMI RWICK AVENUE, LEFT INTO ETNA LANE AN SUBSTANTIALLY ALONG THE SAME ROUT	ND PR	OCEED TO ETNA ROA	
12.3		TO PORT PIETERM, LEFT INT( RANK AN LOOP STI	GH FLATS TAXI RANK, RIGHT INTO AND AL SHEPSTONE ROAD TAXI RANK IN RICHMO ARITZBURG, ENTERING PIETERMARITZBU O COMMERCIAL ROAD, RIGHT INTO LONG D RETURN ALONG LONGMARKET STREET REET, LEFT INTO COMMERCIAL ROAD AND PPOSITE DIRECTION.	ond a Irg al Mark , righ	ND RETURN TO R56 A ONG RICHMOND ROA ET STREET, LEFT INT IT INTO BOSCHOFF S	ND PROCEED TO AD, ALEXANDRA ROAD, O OLD MARKET TAXI TREET, RIGHT INTO
12.4			GHFLATS TAXI RANK INTO ALONG R612 TO K IN MAIN STREET AND RETURN TO HIGH			
12.5		HIGHFLA	TS TO UMZINTO			
			GHFLATS TAXI RANK, TURNS LEFT INTO R ALONG THE SAME ROUTE.	612 AI	ND PROCEED TO UMZ	INTO TAXI RANK AND
12.6		HIGHFLA	TS TO ST FAITHS.			
		FROM HIG	GHFLATS TAXI RANK TO ST FAITHS TAXI R	ANK A	LONG P68 AND RETU	IRN.

		<b>transport</b> Department: Transport <b>Province of KwaZulu-Natal</b>		GAZETTE LGKZNG63-2017- MAR REGION: ALL
1)	Application N	lumber: APP0086049	2)	Gazette Number: LGKZNG63-2017-MAR
3)	Applicant: AL ID NO. 77041: Association:		4)	Applicant Address: P.O BOX 7601 MADADENI 2951
5)	Existing Lice ID NO. 56011	<b>nce Holder:</b> N.S ZIKALALA 10266087	6)	Existing Licence Holder Address: P.O BOX 141948 MADEDENI 2951
7)	Type of appli	cation: NORMAL TRANSFER	8)	<b>Operating Licence Number:</b> LGKZN0103000684
9)	Vehicle Type	: MINIBUS	10)	1 X 15 (SEATED) + 0 (STANDING)
11)	Region: AMA	JUBA		
12.1		DADENI SHOPRITE SHOPPING CENTRE TO DROP TO AND FROM AND TURN TO MAD		SECTIONS WITHIN MADADENI TOWNSHIP. I SHOPRITE SHOPPING CENTRE.
12.2	FROM TA KIRKLANE DRAKENS TURN RIG TURN LEF CENTRE,	) STREET, TURN LEFT INTO ALLEN STREE BURG DRIVE PROCEED STRAIGHT, VIA M HT INTO AMETHYST ROAD PROCEED STRAI T INTO VICTORIA ROAD PROCEED STRAI	EFT A T, PR ONTE RAIGH GHT \	AT VOORTREKKER STREET TURN LEFT INTO OCEED STRAIGHT TURN RIGHT AT VISTA, TURN LEFT INTO AQUAMARINE DRIVE, T TURN RIGHT AT DRAKENSBURG DRIVE, (IA AMAJUBA LODGE, CHECKERS SHOPPING ICK AND DROP TO AND FROM. RETURN WITH
12.3	FROM NE	ND TURN LEFT TO 31 ALLEN STREET AND N LEFT TO R34 ENTER WITH BACK STREE DI STREET ENTER INTO APPROVED TAXI F	D TUR T FRA	

×.					~ ~ = = = = =
1		transport			GAZETTE
2		Department: Transport			LGKZNG63-2017- MAR
	AND AND A SUCCESSION OF A SUCC	Province of KwaZulu-Natal			REGION: ALL
1)	Application	Number: APP0086055	2)	Gazette Number: LGK	ZNG63-2017-MAR
3)	Applicant: S ID NO. 56021 Association:		4)	Applicant Address: 1 BETHMAN STREET NEWGEMAN 3610	
5)	Existing Lice ID NO. 67010	ence Holder: MM SHANDU 065448083	6)	Existing Licence Hold C751 INANDA NEWTO VERULAM, DURBAN KWA ZULU NATAL 4310	
7)	Type of appl	ication: NORMAL TRANSFER	8)	Operating Licence Nu LGKZN1403000568	umber:
9)	Vehicle Type		10)	1 X 15 (SEATED) + 0 (	(STANDING)
		EATER NORTH			
12.1	UMDLOT	I TO DURBAN.			
	FROM APPROVED RANK ON M27 (PREVIOUSLY ROAD 96) AT CALTEX GARAGE, M27 TO AN ON-RAMP M4 SOUTH, LEFT M4 SOUTH UMHLANGA ROCKS DRIVE, LIGHTHOUSE ROAD, LEFT TANNAGER WAY, LAGOON DRIVE, LIGHTHOUSE ROAD ON-RAMP M4 SOUTH TO DURBAN, RIGHT ORDINANCE ROAD, BECOMING LEOPOLD STREET, RIGHT WARWICK AVENUE, RIGHT ALICE STREET RIGHT GREY STREET, PRINCE EDWARD STREET TAXI RANK AND RETURN, LEFT FIELD STREET, RIC OLD FORT ROAD, LEFT M4, HENCE ALONG THE SAME WAY IN THE REVERSE DIRECTION.				E ROAD, LEFT ) DURBAN, RIGHT RIGHT ALICE STREET, T FIELD STREET, RIGHT
12.2	WATERLO	OO TO DURBAN.			
	RÓAD 202 INTO STA	AN APPROVED RANK IN CROCODILE ROA 214, PYTHON ROAD, WOODPECKER ROAD NGER STREET, RIGHT INTO ORDINANCE F RIGHT INTO GREY STREET, LEFT INTO PR	TO R ROAD	OAD M27, M24 OFF RA , INTO LEOPOLD STRE	MP SOUTH ALONG M4, ET, RIGHT INTO ALICE
	ROAD 202 PLUM ST	APPROVED TAXI RANK MDENI ROAD, CRC 214, STIFANOT ROAD, ROAD 20114, LILLY F REET 20108, ON M27 TO M4 OFF – RAMP S TERNATIVE.	ROAD	20113; LEMON ROAD 2	
		GA ROCKS OFF-RAMP LEFT UMHLANGA RO ER WAY, LAGOON DRIVE, LIGHTHOUSE RO			GHTHOUSE ROAD,
	SECOND	ALTERNATIVE.			
	M4 OFF-RAMP TO LA LUCIA MALL, LEFT INTO LINK ROAD, LEFT ARMSTRONG AVENUE, AND TURN AROUND AT THE TAXI RANK ON ARMSTRONG AVENUE, RIGHT LINK ROAD, RIGHT RODGE ROAD TO M4 ON-RAMP ALONG M4 INTO STANGER STREET, RIGHT ORDINANCE ROAD, INTO LEOPOLD STREET, RIGHT INTO WARWICK AVENUE, RIGHT ALICE STREET, RIGHT GREY STREET, LEFT INTO PRINCE ALFRED STREET TAXI RANK.				HT RODGE ROAD TO M4 LEOPOLD STREET,
	RETURN	ROUTE.			
		RINCE EDWARD STREET, LEFT INTO FIELD R STREET INTO M4 AND PROCEED ALONG			

		transport	GAZETTE
- Sh		Department: Transport	LGKZNG63-2017-
		Province of KwaZulu-Natal	MAR REGION: ALL
12.3	WATERL	OO TO VERULAM	
	ŠTIFANA IN IRELAI (B). FROM LOVISA F	M AN APPROVED TAXI RANK IN CROCODILE ROAD, BAT ROAD, WOOD T ROAD 20214, PYTHON ROAD, WOODPECKER ROAD TO M27 ALONG ND STREET AND RETURN ALONG THE SAME ROUTE. M APPROVED TAXI RANK IN MDENI ROAD, CROCODILE ROAD, TO RO ROAD, 2028, CROCODILE ROAD, PLUM STREET 20108, ON M27 ALONG ND STREET AND RETURN ALONG THE SAME ROUTE.	M27 TO THE TAXI RANK AD 20250, ROAD 2026,
	FIRST AL	TERNATIVE	
	TEMPLE	IY OF THE ROUTES AS SET OUT IN PARAGRAPHS (A) AND (B) ALONG VALLEY, GARLAND STREET, MOSS STREET, INTO IRELAND STREET T HE SAME ROUTE.	
	SECOND	ALTERNATIVE	
	IRELAND	TAXI RANK PROCEED TO SOUTH RIDGE, WATERLOO MPA WAYBRID	GE, M27 TO WATERLOO.
12.4	WATERL	OO TO PHOENIX PLAZA.	
	RÓAD 20 R102 TO	I AN APPROVED TAXI RANK IN CROCODILE ROAD, BAT ROAD, WOOD 214, PYTHON ROAD, WOODPECKER ROAD TO M27 TO M4 ON RAMP S PHOENIX HIGHWAY, PROCEED ALONG PHOENIX HIGHWAY TO PHOE TURN ALONG THE SAME ROUTE.	OUTH TO R79 OTTAWA
	20214, ST STREET	1 APPROVED TAXI RANK IN MDENI ROAD, CROCODILE ROAD, TO ROA FIFANAT ROAD, ROAD 20114, LILLY ROAD 20113, LEMON ROAD 2028, ( ON M27 TO M4 ON RAMP SOUTH TO R79, OTTAWA R102 TO PHOENIX PHOENIX P1929 TAXI RANK AND RETURN ALONG THE SAME ROUTE.	CROCODILE ROAD, PLUM
12.5	PIESANG	TO KWAMASHU STATION.	
	INTO SIB	ANK ON ROAD 108466 (NEW ROAD) LEFT INTO ITHENDELE DRIVE INTO ISI ROAD, RIGHT BHEJANE ROAD, RIGHT MALANDELA ROAD TO RANH IE ROUTE.	
12.6	PIESANG	TO DURBAN.	
	BECOMIN	ANK ROAD 108466 (NEW ROAD) LEFT DALMENY ROAD, LEFT NTUZUM. NG ROAD 102 UMNGENI ROAD, SOLDIERS WAY TO SOLDIERS WAY TA REET, LEFT INTO LEOPOLD STREET TO CENTENARY ROAD RANK.	
	BECOMIN ROAD TH LEOPOLE	ANK ROAD 108466 (NEW ROAD), LEFT DALMENY ROAD, LEFT NTUZUM NG R102, M25, RIGHT ALONG N2 TO N2 OFF RAMP WITH INANDA ROAI IROUGH SPRINGFIELD PARK, RIGHT NORTH COAST ROAD, BECOMIN D STREET WARWICK AVENUE TO CENTENARY ROAD TAXI RANK. (NO GERS ALONG UMNGENI ROAD).	D, LEFT M21 INANDA G UMNGENI ROAD, RIGHT
	BECOMIN INTO UMI FIELD ST	ANK ROAD 108466 (NEW ROAD), LEFT DALMENY ROAD LEFT NTUZUM, NG ROAD 102 M25, RIGHT N2 ALONG N2 TO ITS OFF RAMPWITH M21 A NGENI M19 CONNAUGHT BRIDGE, UMNGENI ROAD SOLDIERS WAY T, REET, LEFT INTO LEOPOLD STREET, WARWICK AVENUE TO CENTEN (ING UP OF PASSENGERS ALONG UMNGENI ROAD).	ND UMNGENI LEFT M19, AXI RANK, RIGHT INTO

		transport         Department:         Transport         Province of KwaZulu-Natal		<b>GAZETTE</b> LGKZNG63-2017- MAR REGION: ALL	
1)	Applicatio	n Number: APP0086143	2)	Gazette Number: LGKZNG63-2017-MAR	
3)	ID NO. 780	PN MSOMI 07235195089 on: REUNION TAXI ASSOCIATION	4)	Applicant Address: 38 RADLIFFE ROAD WOODLANDS 4004	
5)		icence Holder: TP XULU 0090576083	6)	Existing Licence Holder Address: PO BOX 54221 UMLAZI DURBAN KWA-ZULU NATAL 4031	
7)	Type of a	pplication: NORMAL TRANSFER	8)	<b>Operating Licence Number:</b> LGKZN1203000750	
9)	Vehicle Ty	rpe: MINIBUS	10)	1 X 15 (SEATED) + 0 (STANDING)	
11)	Region: N	INGIZMU 2			
12.1	ISIPIN AND R	RANK OPPOSITE THE RAILWAY STATION GO ON M35, RIGHT ALEXANDRA AVENUE, ETURN, RIGHT INTO CHURCH LANE, LEFT TO RANK AT REUNION STATION	right in	TO THOMAS AVENUE TO THE ISIPINGO RA	ANK
12.2	AND R	ETURN, RIGHT INTO THOMAS AVENUE, RI IING OLD SOUTH COAST ROAD TO RANK	GHT INTO		NK,
12.3	R102/ I EAST	PROSPECTON ROAD, ACROSS THE FREEN TO ITS JUNCTION WITH JOYNER ROAD, RI	VÁY ON F GHT JOY	H TO ITS JUNCTION WITH R102 LEFT INTO R102 TO ITS JUNCTION WITH THE AVENUE NER ROAD, RIGHT TO ITS JUNCTION WITH RANK ALONG R102, OLD SOUTH COAST RO	ł
12.4	PROSF LEFT ITS JU	PECTON ROAD, ACROSS THE FREEWAY ON NTO AVENUE EAST TO ITS JUNCTION WIT	N R102 T H JOYNE	TO ITS JUNCTION WITH R102, LEFT INTO R1 TO ITS JUNCTION WITH THE AVENUE EAST ER ROAD, CONTINUE ONTO JOYNER ROAD DAD, RETURN TO THE RANK ALONG R102,	ото

			<b>transport</b> Department: Transport			GAZETTE
	AND SHOW		Province of KwaZulu-Natal			MAR REGION: ALL
1)	Ap	plication N	Jumber: APP0086153	2)	Gazette Number: LG	
3)	Ap ID	plicant: Q NO. 72010	S NGCOBO	4)	Applicant Address: M 528 UMLAZI T/SHII P O UMLAZI DURBAN KWA-ZULU NATAL 4031	
5)		isting Lice NO. 62011	nce Holder: AM MZELEMU 35432084	6)	Existing Licence Hol P O BOX 48545 MUNSTER KWA-ZULU NATAL 4275	lder Address:
7)	Ту	pe of appli	cation: NORMAL TRANSFER	8)	Operating Licence N LGKZN1503000623	umber:
9) 11)			: MINIBUS	10)	1 X 15 (SEATED) + 0	(STANDING)
11) 12.1		<u> </u>	BAN WEST II TO HILLCREST.			
10.0		FROM MC PROCEED HILLCRES	DLWENI TAXI RANK TURN RIGHT TO INAND D TO A TAXI STOP NEAR BUS TOYOTA AN ST TAXI RANK AND RETURN TO MOLWENI	D THE	N TURN BACK AT ASI	
12.2		FROM MC	II TO WATERFALL. DLWENI TAXI RANK, TURN RIGHT TO INANI GHT TO ROCK ROAD AND THEN TURN RIGH ALL TAXI RANK AND THEN BACK TO MOLW	HT INT	O INANDA ROAD AND	D DRIVE INTO
12.3		FROM HIL TURN LEF	ST TO PINETOWN. LLCREST TAXI RANK LEFT INANDA ROAD, I TT TO OLD MAIN ROAD AND THEN TURN R XI RANK AND RETURN TO HILLCREST TAX	IGHT <sup>·</sup>	TO ANDERSON ROAD	
12.4		MOLWEN	II TO KLOOF			
		RIGHT IN KLOOF FA	DLWENI TAXI RANK TURN RIGHT TO INAND TO BRIDLE ROAD AND PROCEED PAST KR ALLS ROAD INTO CHURCH ROAD TURN RIG AND RETURN.	ANSK	LOOF NATURE RESE	RVE PROCEED ON
12.5		MOLWEN	II TO DURBAN AND RETURN			
		INTO M13 BEREA RO UNIVERSI	DLWENI TAXI RANK TURN RIGHT TO INAND AND LEFT INTO N3 AT PARADISE VALLEY OAD NORTH, INTO OLD DUTCH ROAD, TUF ITY AVENUE, RIGHT TO LANCERS ROAD, F ED TAXI RANK.	AND RN RIC	PROCEED INTO DURE GHT INTO MARKET RC	BAN, TURN LEFT INTO DAD, RIGHT INTO
		RETURN.				
		STREET, I	ILLS ROAD TAXI RANK, RIGHT INTO WARV LEFT INTO RUSSEL STREET AND PROCEE TO MOLWENI TAXI RANK ALONG THE SAM	D DIR	ECTLY TO THE WEST	ERN FREEWAY (N3) AND

	<b>transport</b> Department: Transport Province of KwaZulu-Nata	I	GAZETTE LGKZNG63-2017- MAR REGION: ALL
FROM W TURN RIC ROAD, TH SHEPSTC INTO ESC RIGHT IN OPPENHI BEVISS F HENWOC STREET, RIGHT IN ON MOOI	YEBANK TAXI RANK TURN I GHT INTO HILLTOP ROAD, T HEN CROSS INTO SANDER ONE ROAD, RIGHT INTO BL COM ROAD, LEFT VALLEY V TO OTTO VOLEK ROAD, TH TO ESCOM ROAD, LEFT INTO GAD, LEFT INTO CHERRY OD ROAD TO REJOIN CHER RIGHT INTO HALIFAX ROAI TO SCOTT ROAD, LEFT INTO DIE STREET, RIGHT INTO H	LEFT TO HILLTOP ROAD, AND TURN FURN RIGHT INTO WYEBANK ROAD, ROAD AND TURN LEFT INTO CONVE ASE ROAD AND TURN RIGHT INTO C IEW ROAD, RIGHT INTO LENNER RO IEN PROCEED ON STAPLETON ROA TO SUFFERT STREET, RIGHT INTO N DEVON ROAD RIGHT INTO OPPENH ROAD, LEFT INTO HENWOOD ROAD RY ROAD, LEFT INTO CHERRY ROAI D TO REJOIN CROMPTON STREET A TO MANORS ROAD, LEFT INTO GLEN ILL STREET THEN JOIN ANDERSON	AND TURN LEFT INTO GLAMIS ENTRY AVENUE AND LEFT INTO CHELSEA AVENUE AND LEFT DAD, LEFT INTO FALCON ROAD, D, RIGHT INTO OLD MAIN ROAD, MASON STREET, RIGHT INTO IEIMER STREET, RIGHT INTO AND TURN AROUND ON D, LEFT INTO CROMPTON ALONG CROMPTON STREET, JUGIE ROAD, THEN PROCEED ROAD AND RANK AT
8.1 FROM AVENUE ALOE AVI WYEBANK CRESCEI BOHMER GLENUGI ANDERSO 8.2 FROM CRESCEI THUTHUH BOSSE S MANORS CRESCEI AND LEF ROAD AN SAME RC	I WYEBANK TAXI RANK TUF AND TURN LEFT INTO DAIS ENUE AND LEFT INTO CHE K ROAD AND TURN RIGHT JNGA ROAD,LEFT UMUNG/ ROAD THEN TURN LEFT IN VT AND RIGHT INTO GLAMI ROAD CROSS INTO HIGH S E ROAD AND TURN RIGHT DN ROAD TAXI RANK AND F I WYBANK TAXI RANK AND F I WYBANK TAXI RANK TURI NT AND TURN LEFT INTO U (A DRIVE AND LEFT INTO V TREET,RIGHT INTO BOHME ROAD AND RIGHT INTO DO VT AND RIGHT INTO FERNL I INTO MANORS ROAD,TUF ID LEFT INTO ANDERSON F DUTE TO WYBANK TAXI RAI	RN LEFT TO CIRCLE DRIVE, PROCEE BY LANE AND TURN RIGHT INTO ALM RRY ROAD, AND TURN RIGHT INTO INTO THUTHUKA DRIVE AND LEFT II A ROAD RIGHT MDONI CRESCENT, L ITO GLAMIS ROAD AND TURN RIGHT S ROAD THEN TURN RIGHT INTO BC STREET, TURN RIGHT INTO CAMPBE INTO KINGS ROAD AND LEFT INTO A RETURN BY THE SAME ROUTE TO W N LEFT INTO UMUNGA ROAD, THEN MUNGA ROAD AND LEFT INTO GLA ER ROAD THEN CROSS INTO HIGH S DONE ROAD, LEFT INTO BEARE DRIV .EIGH ROAD LEFT INTO TYRONE SP RN RIGHT INTO GLENUGIE ROAD AN ROAD INTO ANDERSON ROAD TAXI F NK.	MOND AVENUE AND RIGHT INTO CIRCLE DRIVE AND RIGHT INTO NTO WYEBANK ROAD, RIGHT LEFT UMUNGA ROAD, RIGHT T INTO GORDON PIRRIE DSSE STREET AND RIGHT INTO SLL ROAD WHICH BECOMES ANDERSON ROAD INTO VYBANK TAXI RANK. TURN RIGHT INTO UMDONI ANK ROAD AND RIGHT INTO AMIS ROAD, TURN RIGHT INTO AMIS ROAD, TURN RIGHT INTO SREET AND RIGHT INTO (E,CROSS TO JOIN FAIRVIEW Y,RIGHT INTO PADFIELD ROAD ID TURN RIGHT INTO KINGS RANK AND RETURN BY THE
TURN RIG TURN RIG INTO KLC RIGHT IN ROAD AN ROAD, PR MAIN RO, ROAD AN ROUTE T 9 WYEBA FROM WY TURN BA ROAD, TL HILLCLIM ROUTE A KYLAMI F INTO ALB	GHT INTO ROCK AND TURN GHT INTO KRANTZVIEW RC DOFLANDS ROAD AND LEF TO DAN PIENAAR ROAD,LE ID RIGHT INTO IMPANGELE COCEED TO WILLINGDON A AD,AND TURN LEFT INTO V ID RIGHT INTO ANDERSON O WYBANK TAXI RANK. NK AND WESTMEAD AND F YEBANK TAXI RANK TURN I CK BY THE SAME ROAD AN JRN LEFT INTO M13 AND R B ROAD INTO GOODWOOD ND TURN RIGHT INTO HILL ROAD, TURN LEFT INTO CIF	I RIGHT INTO WYBANK ROAD, RIGHT AD AND TURN LEFT INTO EDWIN SV F INTO BUCKINGHAM ROAD AND LEI ETT INTO DOUGLAS ROAD AND TUR ROAD, TURN LEFT INTO ABELIA RO VENUE TURN RIGHT INTO PIONEER (ILLAGE ROAD LEFT INTO M13 AND ROAD INTO ANDERSON TAXI RANK RETURN RETURN RETURN RIGHT INTO FANNIN ROAD, PROCEE ID TURN RIGHT INTO WYEBANK RO IGHT INTO RICHMOND ROAD, TURN D ROAD, PROCEED TO P.M.C. GROU CLIMB ROAD, TURN LEFT INTO SUK ROUT ROAD AND TURN LEFT INTO N FO WESTMEAD ROAD AND TURN LE	TINTO MARIEVALE DRIVE AND WALES ROAD AND PROCEED FT INTO EMOLWENI ROAD AND N LEFT INTO KLOOF FALLS AD AND RIGHT INTO CHURCH ROAD,PROCEED INTO OLD TURN LEFT INTO OLD MAIN AND RETURN BY THE SAME ED TO UMGABABA ROAD AND AD, PROCEED TO PIONEER RIGHT TO TRAFFORD ROAD, P AND RETURN BY THE SAME (UZA ROAD, TURN RIGHT INTO MALCOLM ROAD, TURN RIGHT FT INTO RICHMOND ROAD,
	FROM WY TURN RIC ROAD, TH SHEPSTC INTO ESC RIGHT IN OPPENHI BEVISS F HENWOC STREET, RIGHT IN ON MOOI ANDERSC WYEBAN 8.1 FROM AVENUE ALOE AVI WYEBAN INTO UMI WYBANK CRESCEI BOHMER GLENUGI ANDERSC 8.2 FROM WYEBAN INTO UMI WYBANK CRESCEI BOHMER GLENUGI ANDERSC 8.2 FROM CRESCEI THUTHUH BOSSE S MANORS CRESCEI AND LEF ROAD AN SAME RC 8.3 FROM TURN RIC TURN BA ROAD, PR MAIN RO, ROAD AN ROAD, AN	Department: Transport Province of KwaZulu-Nata WYEBANK TO NEW GERMANY - PIN FROM WYEBANK TAXI RANK TURN I TURN RIGHT INTO HILLTOP ROAD, T ROAD, THEN CROSS INTO SANDER SHEPSTONE ROAD, RIGHT INTO BL INTO ESCOM ROAD, LEFT VALLEY V RIGHT INTO OTTO VOLEK ROAD, TH RIGHT INTO ESCOM ROAD, LEFT INTO BEVISS ROAD, LEFT INTO CHERRY HENWOOD ROAD TO REJOIN CHER STREET, RIGHT INTO HALIFAX ROAI RIGHT INTO SCOTT ROAD, LEFT INTO MOODIE STREET, RIGHT INTO H ANDERSON ROAD TAXI RANK AND F WYEBANK TO PINETOWN AND RETU 8.1 FROM WYEBANK TAXI RANK TUR AVENUE AND TURN LEFT INTO CHE WYEBANK ROAD AND TURN RIGHT INTO UMUNGA ROAD, LEFT INTO CHE WYEBANK ROAD THEN TURN LEFT INTO CRESCENT AND RIGHT INTO GLAMI BOHMER ROAD CROSS INTO HIGH GLENUGIE ROAD AND TURN RIGHT ANDERSON ROAD TAXI RANK AND F 8.2 FROM WYBANK TAXI RANK TURN CRESCENT AND RIGHT INTO GLAMI BOHMER ROAD CROSS INTO HIGH GLENUGIE ROAD AND TURN RIGHT ANDERSON ROAD TAXI RANK AND F 8.2 FROM WYBANK TAXI RANK TURN CRESCENT AND RIGHT INTO BOHME MANORS ROAD AND RIGHT INTO W BOSSE STREET, RIGHT INTO BOHME MANORS ROAD AND RIGHT INTO W BOSSE STREET, RIGHT INTO BOHME MANORS ROAD AND RIGHT INTO V BOSSE STREET, RIGHT INTO FERNL AND LEFT INTO MANORS ROAD, TUF ROAD AND LEFT INTO ANDERSON F SAME ROUTE TO WYBANK TAXI RANK TURN TURN RIGHT INTO ROCK AND TURN TURN RIGHT INTO ROCK AND TURN TURN RIGHT INTO ROAD AND RIGHT INTO V ROAD AND LEFT INTO MANORS ROAD, TUF ROAD AND LEFT INTO MANORS ROAD, TUF ROAD AND RIGHT INTO ANDERSON F SAME ROUTE TO WYBANK TAXI RANK TURN TURN RIGHT INTO KRANTZVIEW RC INTO KLOOFLANDS ROAD AND LEFT RIGHT INTO DAN PIENAAR ROAD, LEF RIGHT INTO AND RIGHT INTO MILL ROAD, AND RIGHT INTO MILL WYEBANK AND WESTMEAD AND F FROM WYEBANK TAXI RANK TURN I FROM WYEBANK TAXI RANK TURN I FROM WYEBANK TAXI RANK TURN I FROM WYEBANK AND WESTMEAD AND R HILLCLIMB ROAD INTO GOODWOOD ROUTE AND TURN RIGHT INTO MILEFT INTO CIF INTO ALBERT ROAD, TURN LEFT INTO CIF INTO ALBERT ROAD, TURN LEFT INTO CIF INTO AL	Department: Transport Province of KwaZulu-Natal WYEBANK TO NEW GERMANY - PINETOWN AND RETURN FROM WYEBANK TAXI RANK TURN LEFT TO HILLTOP ROAD, AND TURN TURN RIGHT INTO HILLTOP ROAD, TURN RIGHT INTO WYEBANK ROAD, ROAD, THEN CROSS INTO SANDER ROAD AND TURN RIGHT INTO CONVI SHEPSTONE ROAD, RIGHT INTO BLASE ROAD AND TURN RIGHT INTO CONVI SHEPSTONE ROAD, RIGHT INTO BLASE ROAD AND TURN RIGHT INTO CONVI SHEPSTONE ROAD, LEFT VALLEY VIEW ROAD, RIGHT INTO LENNER RR RIGHT INTO OTTO VOLEK ROAD, THEN PROCEED ON STAPLETON ROA RIGHT INTO OTTO VOLEK ROAD, THEN PROCEED ON STAPLETON ROA RIGHT INTO OTTO VOLEK ROAD, LEFT INTO SUFFERT STREET, RIGHT INTO I DPPENHEIMER STREET, LEFT INTO DEVON ROAD RIGHT INTO OPEON BEVISS ROAD, LEFT INTO CHERRY ROAD, LEFT INTO HENWOOD ROAD HENWOOD ROAD TO REJOIN CHERRY ROAD, LEFT INTO GLEN ON MOODIE STREET, RIGHT INTO HILL STREET THEN JOIN ANDERSON ANDERSON ROAD TAXI RANK AND RETURN TO WYBANK ALONG THE S WYEBANK TO PINETOWN AND RETURN 8.1 FROM WYEBANK TAXI RANK TURN LEFT TO CIRCLE DRIVE, PROCEI AVENUE AND TURN LEFT INTO DAISY LANE AND TURN RIGHT INTO ALI ALOE AVENUE AND TURN LEFT INTO GLAMIS ROAD AND TURN RIGHT INTO ALI ALOE AVENUE AND TURN LEFT INTO CHERRY ROAD AND TURN RIGHT INTO ALI ALOE AVENUE AND TURN LEFT INTO GLAMIS ROAD AND TURN RIGHT INTO ALI ALOE AVENUE AND TURN LEFT INTO GLAMIS ROAD AND TURN RIGHT INTO MWYBBANK ROAD AND TURN RIGHT INTO THUTHUKA DRIVE AND LEFT I INTO UMUNGA ROAD, LEFT INTO HIGH STREET, TURN RIGHT INTO RABE GLENUGIE ROAD AND TURN RIGHT INTO KINGS ROAD AND LEFT INTO B BOHMER ROAD CROSS INTO HIGH STREET, TURN RIGHT INTO CAMPBE GLENUGIE ROAD AND TURN RIGHT INTO MUNGA ROAD AND LEFT INTO MYB THUTHUKA DRIVE AND LEFT INTO UMUNGA ROAD AND LEFT INTO B BOHMER ROAD CROSS INTO HIGH STREET, TURN RIGHT INTO CAMPBE GLENUGIE ROAD AND TURN RIGHT INTO MONG ROAD AND LEFT INTO B BOHMER ROAD CROSS INTO HIGH STREET, TURN RIGHT INTO CAMPBE GLENUGIE ROAD AND RIGHT INTO BOHMER ROAD THEN LEFT INTO BUS MANORS ROAD AND RIGHT INTO BOHMER ROAD THEN CROSS INTO HIGH S MAND RS ROAD AND RIGHT INTO PROBANK ROA

	transport         Department:         Transport         Province of KwaZulu-Natal	GAZETTE LGKZNG63-2017- MAR REGION: ALL
12.9	1. MOLWENI TO PINETOWN.	
	FROM MOLWENI TAXI RANK TURN RIGHT TO INANDA ROAD AND P HILLCREST THEN TURN LEFT TO OLD MAIN ROAD AND LEFT TO M OLD MAIN ROAD AND TURN RIGHT TO ANDERSON RD. INTO ANDE TO MOLWENI.	13 PROCEED AND TURN LEFT INTO
12.10	2. MOLWENI TO NEW GERMANY.	
	FROM MOLWENI TAXI RANK TURN RIGHT TO INANDA ROAD PROC TURN LEFT TO M13 AND TURN LEFT TO OLD MAIN ROAD IN PINET RD. AND THEN TURN RIGHT TO LAUTH ROAD AND TURN LEFT TO TO SHEPSTONE RD. TO NEW GERMANY AND TURN AROUND AND	OWN AND TURN LEFT TO GLENUGIE CROMPTON STREET AND THEN LEFT
12.11	3. MOLWENI TO WESTMEAD.	
	FROM MOLWENI TAXI RANK TURN RIGHT TO INANDA RD. TURN LE TO M13 TURN RIGHT TO RICHMOND ROAD LEFT TO TRAFFORD RO LEFT ALEXANDER ROAD AND RETURN BY THE SAME ROUTE.	

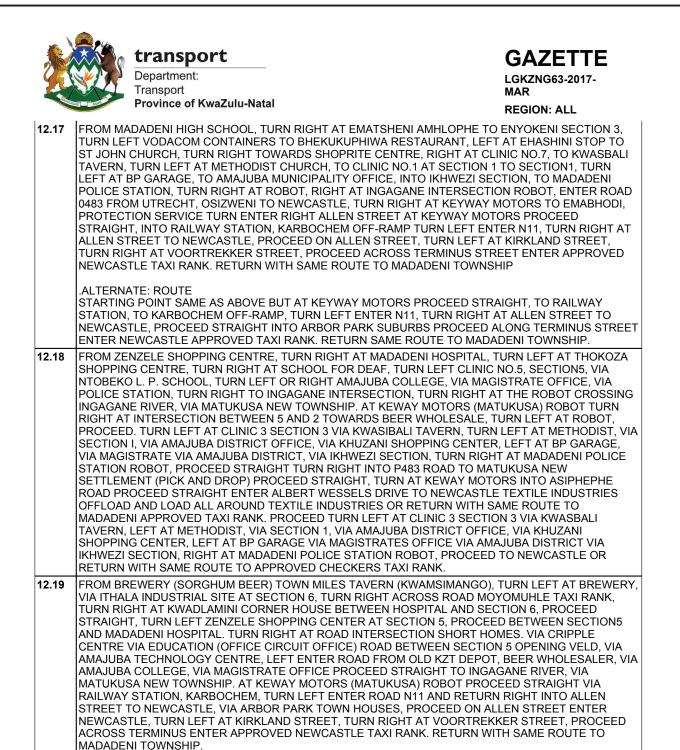
	<b>transport</b> Department:         Transport         Province of KwaZulu-Natal		GAZETTE LGKZNG63-2017- MAR REGION: ALL
1)	Application Number: APP0086202	2)	Gazette Number: LGKZNG63-2017-MAR
3)	Applicant: CM ZAKWE ID NO. 6501016305089 Association: MAHLABATHINI-ULUNDI TRANS. ASSOCIATION	4)	Applicant Address: PO BOX 914 ULUNDI 3838
5)	Existing Licence Holder: JR MSEZANE ID NO. 5604190555080	6)	Existing Licence Holder Address: P.O. BOX 484 MAHLABATHINI ULUNDI KWA-ZULU NATAL 3869
7)	Type of application: NORMAL TRANSFER	8)	<b>Operating Licence Number:</b> LGKZN0803000779
9)	Vehicle Type: MINIBUS	10)	1 X 13 (SEATED) + 0 (STANDING)
	Region: ZULULAND		
12.1	CHARTER SERVICE FROM MAHLABATHINI ULU ONLY. NO PICKING UP OR SETTING DOWN OF		
12.2	ALONG R66 UNTIL JOINING DOKODWENI RAM F DURBAN, TURN LEFT INTO ALICE STREET AND TURN RIGHT INTO OSBORNE TAXI RANK (DURE STAMFORT HILL ROAD AND TURN RIGHT INTO UMHLANGA RIDGE INTO N2 NORTH OR PROCE JUNCTION. RETURN TO ULUNDI PLAZA TAXI RA	PLAZA STF OFF-LOAI BAN STATI ARGYLE S ED WITH N	AIGHT INTO N3. PROCEED ALONG N3 UNTIL D, TURN RIGHT UMNGENI ROAD (R102) AND ON) OFF-LOAD AND LOAD, PROCEED WITH STREET (M4) NORTH COAST, TURN LEFT INTO M4 NORTH AND JOIN N2 NORTH AT BALLITO
12.3	ULUNDI TO EMPANGENI		
	FROM ULUNDI PLAZA TAXI RANK JOIN PRINCES HIGHWAY (R66) AND JOIN R34 AND TURN INTO LOADING , REJOIN R34 TO MAXWELL OLD TAXI TAXI RANK USING THE SAME ROUTE.	BIYELA S	
12.4	ULUNDI TO MELMOTH		
	FROM ULUNDI PLAZA TAXI RANK JOIN PRINCES HIGHWAY (R66) AND JOIN R34, TURN LEFT TO MELMOTH TAXI RANK. RETURN TO ULUNDI PL	MELMOTH	, TURN LEFT INTO VICTORIA STREET INTO
12.5	ULUNDI TO VRYHEID		
	FROM ULUNDI PLAZA TAXI RANK JOIN PRINCES HIGHWAY (R66). TURN LEFT INTO R34 AND PR CHURCH STREET INTO VRYHEID PLAZA TAXI R CRESCENT STREET DIRECT TO THE RAILWAY RANK USING THE SAME ROUTE.	OCEED AL	ONG THE ROAD INTO VRYHEID AND JOIN LOAD AND LOAD. PROCEED TO STRETCH
12.6	ULUNDI TO NONGOMA		
	FROM ULUNDI PLAZA TAXI RANK JOIN PRINCES HIGHWAY, TURN RIGHT INTO R66 AND PROCES ULUNDI PLAZA TAXI RANK USING THE SAME R	ED TO NO	
12.7	ULUNDI TO MANDINI		
	FROM ULUNDI PLAZA TAXI RANK JOIN PRINCES JOINING R102 AND TURN RIGHT PASSING GING PROCEED TO MANDINI PLAZA TAXI RANK. RET ROUTE.	GINDLOVU	, TURN RIGHT INTO MANDINI ROAD AND

	transport         Department:         Transport         Province of KwaZulu-Natal	GAZETTE LGKZNG63-2017- MAR REGION: ALL
12.8	ULUNDI TO JOHANNESBURG	
	FROM ULUNDI PLAZA TAXI RANK JOIN PRINCESS MAGOGO ROAD AND AND JOIN R34 NORTH, JOIN N11 NORTH TO R23 PASSING VOLKRUST LEFT INTO VOSLOORUS TAXI RANK, OFFLOAD AND REJOIN N3 NORTH TURNING INTO RISSIK STREET PROCEED AND TURN RIGHT INTO DEV INTO WANDERERS STREET, PARK CITY TAXI RANK, OFF-LOAD AND LO TAXI RANK USING THE SAME ROUTE.	AND JOIN N3 NORTH AND TURN 1. JOIN M1 NORTH INTO M2 EAST ILLIERS STREET AND TURN LEFT
12.9	ULUNDI TO NKANDLA	
	FROM ULUNDI PLAZA TAXI RANK JOIN PRINCESS MAGOGO ROAD AND NORTH. TURN LEFT INTO NKANDLA ROAD AND PROCEED TO NKANDL LOAD. RETURN TO ULUNDI PLAZA TAXI RANK USING THE SAME ROUT	LA TAXI RANK, OFF-LOAD AND
12.10	ULUNDI TO NQUTHU VAI BABANANGO	
	FROM ULUNDI PLAZA TAXI RANK JOIN PRINCESS MAGOGO ROAD AND TO BABANANGO, OFF-LOAD AT BABANANGO TAXI RANK. PROCEED A RANK, OFF-LOAD AND LAOD. RETURN BACK TO ULUNDI PLAZA TAXI F	LONG R68 TO NQUTHU TAXI

		<b>transport</b> Department: Transport Province of KwaZulu-Natal		GAZETTE LGKZNG63-2017- MAR REGION: ALL	
1)	Application N	Number: APP0086249	2)	Gazette Number: LGKZNG63-2017-MAR	
3)	ID NO. 56021	DH HLATSHWAYO 15557082 MADADENI TAXI OWNERS ASSOCIATION	4)	Applicant Address: P.O BOX 60832 INGQAYIZIVELE	
				2957	
5)	Existing Lice ID NO. 83102	ence Holder: TM SIMELANE 05972081	6)	Existing Licence Holder Address: P.O BOX169 NEWCASTLE KWAZULU-NATAL 2940	
7)	Type of appli	ication: NORMAL TRANSFER	8)	<b>Operating Licence Number:</b> LGKZN0103000657	
9)	Vehicle Type	: MINIBUS	10)	1 X 15 (SEATED) + 0 (STANDING)	
11)	Region: AMA	JUBA			
12.1	12.1 FROM KWABESTER (TURN OFF TO ISCOR), VIA HOSTEL, VIA EGESINI, RIGHT AT ROAD INTERSECTION, RIGHT AT ZENZELE T-JUNCTION (BETWEEN 4 AND 5), VIA WALL TO WALL SHOP, VIA SURGERY, VIA EZINCWADINI, VIA MAZIBUYE TESTING STATION, LEFT OF RIGHT VIA AMAJUBA COLLEGE, VIA MAGISTRATES OFFICE, VIA POLICE STATION, TURN RIGHT AT INGAGANE INTERSECTION AND ROBOT. AT KEYWAY MOORS PROCEED STRAIGHT VIA RAILWAY STATION, VIA KARBOCHEM, TURN LEFT OR ENTER N11 ROAD, TURN RIGHT AT ALLEN STREET, VIA ARBOR PARK, POLICE STATION/NEWCASTLE HIGH SCHOOL, TURN LEFT AT KIRKLAND STREET, TURN RIGHT AT VOORTREKKER STREET PROCEED ACROSS TERMINUS STREET ENTER APPROVED NEWCASTLE TAXI RANK. RETURN WITH SAME ROUTE TO MADADENI TOWNSHIP OR FROM BESTER STOP T-DISJUNCTION (ISCOR PTY LTD), TURN OFF. TURN LEFT AT EMATSHENI AMHLOPHE PROCEED STRAIGHT VIA OLD KZT DEPOT, VIA WORLD OF PRAISE CHURCH, TURN RIGHT AT T-JUNCTION, TURN LEFT AT ROBOT BEER WHOLESALE, ENTER ROAD BETWEEN SECTION 2 EAST AND SECTION 5 WEST, TURN RIGHT PROCEED ON ROAD, VIA SECTION 5, AMAJUBA COLLEGE, MAGISTRATES OFFICE AND POLICE STATION PROCEED TO INGAGANE T-JUNCTION, TURN RIGHT TO INGAGANE INTERSECTION. AT KEWWAY MOTORS (MATUKUSA) ROBOT PROCEED STRAIGHT VIA RAILWAY STATION KARBOCHEM, TURN LEFT ENTER ROAD 11 AND TURN RIGHT INTO ALLEN STREET TO NEWCASTLE. VIA ARBOR PARK TOWN HOUSES, PROCEED ON ALLEN STREET ENTER NEWCASTLE, TURN LEFT AT KIRKLAND STREET, TURN RIGHT AT VOORTREKKER STREET PROCEED ACROSS TERMINUS STREET ENTER APPROVED NEWCASTLE TAXI RANK. RETURN WITH SAME ROUTE TO MADADENI TOWNSHIP.				
12.2	STOP, VIA TURN RIG JUNIOR P SECTION LIGHT INE ROBOT T UTRECHT KEYWAY TEXTILE I STREET F PROCEEL	A POST BOX, TURN LEFT AT STAFFORD CL GHT AT ROAD INTERSECTION VIA DEDANG RIMARY, TURN RIGHT ENTER L SECTION 3 7 AND SECTION 6 TO MADADENI BREWER DUSTRIES, VIA BINDA HARDWARE MOYOM URN RIGHT ENTER MAIN ROAD P483 FROM T TO NEWCASTLE AT INGAGANE ROBOT C MOTORS ROBOT INTO ASIPHEPHE ROAD NDUSTRIES EMABHODINI TO NEWCASTLE PROCEED TURN LEFT AT KIRKLAND STREE	LINIC ( GIFUNI STRAI RY VIA IUHLE M NEV ROSS ENTE E VIA F E VIA F ET, TU	VIRGINIA SUPERMARKET, VIA MADADENI TAXI RANK AND COMMUNITY CENTRE. AT VCASTLE TO OSIZWENI, BUFFALO FLATS AND -OVER INGAGANE RIVER TURN LEFT AT R ALBERT WESSELS ROAD. VIA LIGHT AND PROTECTION SERVICE TURN RIGHT ALLEN	

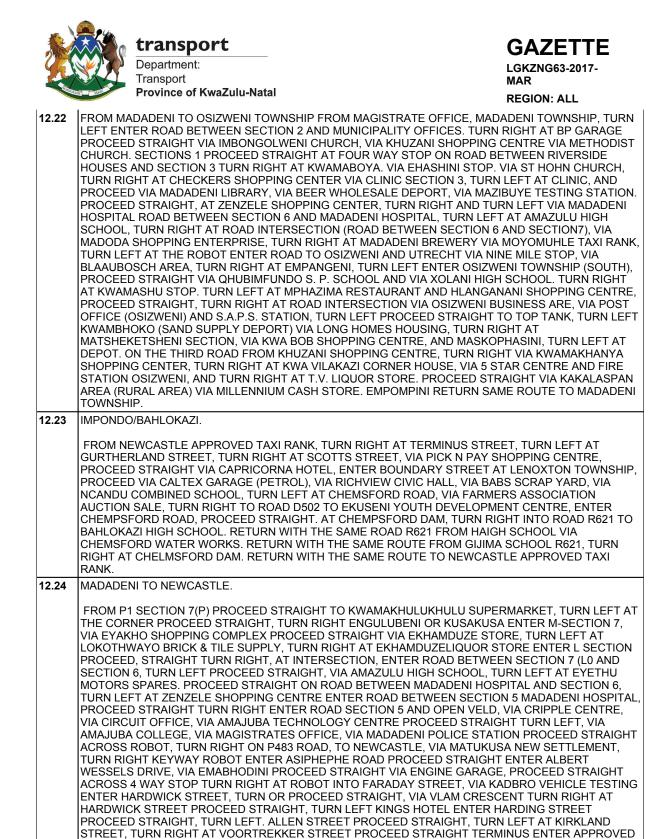
`				
		transport		GAZETTE
	N.A.	Transport		LGKZNG63-2017- MAR
2005	ALUHE SAUHE	Province of KwaZulu-Natal		REGION: ALL
12.3	TURN LE HOSPITA AMAJUBA MAGISTF ROBOT F ASIPHEP AND LIGH ALTERNA FROM EG TURN RIG	SECTION TAXI RANK R826 HOUSE F FT RASTA PAZZA SHOP, STRAIGHT L, TURN RIGHT AT INTERSECTION, A TECHNOLOGY CENTRE, TURN LEI RATES OFFICES AND MADADENI PO ROAD 483, VIA MATUKUSA NEW SET HE ROAD, PROCEED STRAIGHT EN AT INDUSTRIES. ATIVE ROUTE SESINI SECTION 7 R VIA KHULAKAH GHT AT MCEBOWDUWAZI PRIMARY	, VIA ZENZELE SHOPPING COMPL VIA CRIPPLE CENTRE AND VIA CI FT ENTER SECTION 2, VIA AMAJU LICE SERVICE, TURN LEFT AT INC TLEMENT, AT AMATUKUSA ROBC TER ALBERT WESSELS ROAD, VI LE CRÈCHE, VIA MCEBOWOLWAZ SCHOOL, TURN LEFT AT L POST	EX, VIA MADADENI RCUIT OFFICE, VIA BA COLLEGE, VIA GAGANE INTERSECTION IT, TURN RIGHT INTO A EMABHODINI TEXTILE CI PRIMARY SCHOOL, OFFICE BOX, TURN LEFT
	MADADE CIRCUIT COLLEGE STATION PROCEE STRAIGH ACROSS	E L597, TURN RIGHT AT MAZULU H NI HOSPITAL, TURN RIGHT AT ROAI OFFICE, VIA AMAJUBA TECHNOLOG , VIA MAGISTRATES OFFICE AND S , TURN RIGHT AT ASIPHEPHE ROAI D STRAIGHT, VIA PROTECTION SEF IT, TURN LEFT AT KIRKLAND STREE TERMINAL STREET, ENTER NEWCA O MADADENI SECTION.	D INTERSECTION, VIA CRIPPLE CI GY, TURN LEFT, ENTER SECTION GAPS STATION, PROCEED STRAIG D, ENTER ALBERT WESSELS ROA VICES, TURN RIGHT, ENTER ALLI T, TURN RIGHT AT VOORTREKKE	ENTRE, VIA EDUCATIÓN 2 ROAD, VIA AMAJUBA HT, VIA IKHWEZI D, VIA AMABHODINI EN STREET, PROCEED R STREET, PROCEED
12.4	STORE, 1 REST ON MKHULUI GO STRA AT EKHA RIGHT AT INDUSTR COMMUN UTRECH RETURN RAMP, TU ARBOR P	ARM/SIZANANI SCHOOL GRAVEL R FURN RIGHT STRAIGHT, ACROSS TI I THE RIGHT, ENTER P 1 SECTION (I KHULU STORE, TURN RIGHT AT KU IGHT VIA EKUPHAKAMENI STORE, MDUZE LIQUOR STORE L SECTION, MDUZE LIQUOR STORE L SECTION, MADADENI BREWERY VIA VIRGINI IES, VIA BINDA BUILDING MATERIA IITY CENTRE. AT ROBOT TURN RIG T- STRAIGHT ACROSS INGAGANE R RIGHT TO ALBERT WESSELS DRIVI JRN LEFT ENTER N11 ABOUT 1 KILC PARK STRAIGHT INTO TOWN (ALLEN VE ACROSS STREET ENTER APPRO	HE THEKU RIVER/BUTHELEZI SHO MTN ARIAL) BUHLEBOMSHADO SH SAKUSA/SOMETHING XM SECTIO TURN LEFT AT LOKOTHWAYO BR VIA MADODA BUTCHERY AND CA A SUPERMARKET, VIA MADADEN L SUPPLY STORE, STRAIGHT MOV HT ENTER MAIN ROAD FROM NEV IVER ROBOT TO THE NEXT ROBO E OR STRAIGHT, VIA RAILWAY ST OMETER DRIVE TURN RIGHT INTO I STREET) TURN LEFT AT KIRKLAI	OP 1087, VIA HLONIPHANI HOP, TURN LEFT AT N, VIA EYAKHO COMPLEX ICK BLOCKS, TURN RIGHT AFÉ ENTERPRISE, TURN I LIGHT TEXTILE (OMUHLE TAXI RANK VIA WCASTLE TO OSIZWENI IT VIA KEYWAY MOTORS, ATION KARBOCHEM OFF- O ALLEN STREET, VIA
12.5	RANK IN STREET, STRAIGH RIGHT IN RETURN	EWCASTLE TAXI RANK AND FROM M NEWCASTLE PROCEED STRAIGHT TURN LEFT AT KIRKLAND STREET, IT VIA ARBOR PARK SUBURBS, TUR TO P483 PROCEED STRAIGHT TUR THE SAME ROAD TO CAVERN ROB NI TO UTRECHT, TURN RIGHT AT UT	ACROSS TERMINUS STREET, INT TURN RIGHT AT ALLAN STREET ( N LEFT ENTER N11 ROAD PROCE N LEFT AT CAVERN ROBOT TO (P OT, TURN LEFT AT ROBOT, ENTEF	O VOORTREKKER MAIN STREET) PROCEED ED STRAIGHT, TURN ICK UP POINT) SECTION 6 R P483 ROAD, VIA
12.6	FROM NI STREET, TURN TO ROAD, TU	STLE TO ESTCOURT. EWCASTLE APPROVED TAXI RANK, TURN RIGHT ENTER ALLEN STREE PETERS ROAD, TURN RIGHT TO C JRN RIGHT TO HARDING STREET E E ROUTE TO NEWCASTLE.	T, TURN RIGHT TO N11, TURN LEF DLENSE ROAD, TURN LEFT TO R1	T TO HELPMEKKAR, 103, ENTER ALEXANDRA
12.7	FROM NI VOORTR RIGHT TO	TLE TO LADYSMITH. EWCASTLE APPROVED TAXI RANK EKKER STREET TURN LEFT AT KIRI D N11 JOIN CRAWCHAW STREET, TI WITH THE SAME ROUTE TO NEWC/	KLAND STREET, TURN RIGHT ENT JRN LEFT ENTER LADYSMITH API	ER ALLEN STREET, TURN
12.8	FROM N VOORTR TURN LE INDUSTR TURN LE	TLE TO PITERMARITZBURG. EWCASTLE APPROVED TAXI RANK EKKER STREET, TURN LEFT TO KIR FT TO N11, TURN LEFT TO HELPME IAL, TURN RIGHT TO COLENSO RO. FT TO EAST STREET ENTER PIETER DUTE TO NEWCASTLE.	KLAND STREET, TURN RIGHT EN KKAR ROAD, TURN RIGHT TO PE AD, TURN RIGHT TON3, TURN LEF	TER ALLEN STREET, TERS ROAD THROUGH T TO CHURCH STREET,

	transport         Department:         Transport         Province of KwaZulu-Natal	GAZETTE LGKZNG63-2017- MAR REGION: ALL
12.9	NEWCASTLE TO DURBAN. FROM NEWCASTLE APPROVED TAXI RANK, PROCEED ACROSS VOORTREKKER STREET, TURN LEFT INTO KIRKLAND STREET, TU PROCEED STRAIGHT, TURN RIGHT TO N11, TURN LEFT TO HELP ROAD, TURN RIGHT TO COLENSO ROAD, TURN LEFT TO R103, TU STREET, TURN LEFT TO ALBERT ROAD, TURN RIGHT TO MNGEN TAXI RANK CORNER OF UMNGENI ROAD AND OSBORN ROAD. RE NEWCASTLE.	URN RIGHT ENTER ALLEN STREET MEKKAR, TURN RIGHT TO PETERS JRN LEFT TO N3, TURN LEFT TO ALICE I ROAD ENTER APPROVED DURBAN ETURN WITH THE SAME ROUTE TO
12.10	FROM MADADENI SHOPRITE SHOPPING CENTRE TO ALL SECTIO PICK AND DROP TO AND FROM AND TURN TO MADADENI SHOPP	
12.11	NEWCASTLE TAXI RANK TO NEWCASTLE TOWNLANDS. FROM TAXI RANK INTO TERMINUS STREET TURN LEFT AT VOOF KIRKLAND STREET, TURN LEFT INTO ALLEN STREET, PROCEED DRAKENSBURG DRIVE PROCEED STRAIGHT, VIA MONTE VISTA, TURN RIGHT INTO AMETHYST ROAD PROCEED STRAIGHT TURN TURN LEFT INTO VICTORIA ROAD PROCEED STRAIGHT VIA AMA CENTRE, TURN RIGHT AT ROBOT INTO ALLEN STREET PICK AND SAME ROUTE TO NEWCASTLE TAXI RANK.	STRAIGHT TURN RIGHT AT TURN LEFT INTO AQUAMARINE DRIVE, RIGHT AT DRAKENSBURG DRIVE, JUBA LODGE, CHECKERS SHOPPING
12.12	NEWCASTLE TO EMPANGENI. FROM MADADENI SECTION 6 AND NEWCASTLE TAXI RANK. FROM ACROSS TERMINUS STREET INTO VOORTREKKER STREET, TUR RIGHT AT ALLEN STREET PROCEED STRAIGHT VIA ARBOR PARK PROCEED STRAIGHT TURN RIGHT TO P483 ROAD VIA BLAAUBOS RIGHT AT UTRECHT ROAD INTERSECTION ENTER R34 ROAD PRO BLOODRIVER ENTER R33 ROAD AND R34 PROCEED STRAIGHT V TO VRYHEID, TURN RIGHT AT CROSS ROADS BEFORE ENTERING VIA VRYHEID PROCEED STRAIGHT VIA MELMOTH, TURN LEFT AT PROCEED STRAIGHT ON R34 ENTER EMPANGENI MAIN ROAD TU CENTER ENTER ?A? TAXI RANK EMPANGENI, RETURN SAME ROU	N LEFT AT KIRKLAND STREET, TURN SUBURB, TURN LEFT INTO N11 ROAD SCH OSIZWENI TO UTRECHT, TURN OCEED STRAIGHT TURN LEFT AT 'IA STILWATER BP GARAGE ON ROAD G VRYHEID PROCEED ON R34 ROAD FENKWALINI NDUNDULU AREA JRN RIGHT AT BOXER SHOPPING
12.13	NEWCASTLE TO FRANKFORT	
	FROM NEWCASTLE TAXI RANK EXIT WITH VOORTREKKER STREE STREET AND TURN LEFT TO 31 ALLEN STREET AND TURN LEFT AND TURN LEFT TO R34 ENTER WITH BACK STREET FRANKFORT NAMAHADI STREET ENTER INTO APPROVED TAXI RANK IN FRAN SAME ROUTE.	TO ROAD R34 TURN RIGHT TO R103 I WITH RIGHT AND TURN RIGHT
12.14	NEWCASTLE TO NORMANDIEN.	
	FROM NEWCASTLE TAXI RANK EXIT WITH TERMINUS STREET TO TURN RIGHT WITH SCOTT STREET TO LENNOXTON WITH ROAD RETURNING USING SAME ROUTE.	
12.15	NEWCASTLE TO UTRECHT. FROM NEWCASTLE TAXI RANK WITH VOORTREKKER STREET TU AND TURN LEFT TO 31 ALLEN STREET AND TURN LEFT TO JOIN I ROAD AND TURN LEFT TO UTRECHT INTO APPROVED TAXI RANK SAME ROUTE.	N11 ROAD TURN RIGHT TO UTRECHT
12.16	FROM MADADENI LIBRARY AND COMMUNITY HALL, TURN LEFT II AT ROBOT, AND PROCEED TO AMAJUBA COLLEGE, MAGISTRATE LIBRARY, TURN RIGHT TO ROAD INTERSECTION BETWEEN SECT KWASBALI TAVERN (BETWEEN 2 AND 3), TURN LEFT METHODIST CLINIC, KHUZANI SHOPPING CENTRE, PROCEED STRAIGHT TO B MUNICIPALITY OFFICE, IKHWEZI SECTION/POLICE STATION, TUR INGAGANE ROAD INTERSECTION. TURN RIGHT AT THE ROBOT C MATUKUSA NEW TOWNSHIP AT KEYWAY MOTORS (MATUKUSA) RAILWAY STATION KARBOCHEM. TURN LEFT ENTER ROAD N11 / NEWCASTLE INTO ARBOR PARK TOWN HOUSES, PROCEED ON / TURN LEFT AT KIRKLAND STREET, TURN RIGHT AT VOORTREKK TERMINUS STREET ENTER APPROVED NEWCASTLE TAXI RANK. MADADENI TOWNSHIP	E OFFICE. OR FROM MADADENI FION 2 AND 3, TURN LEFT TO CHURCH, PROCEED TO SECTION 1 P GARAGE, AMAJUBA DISTRICT IN RIGHT AT ROBOT, TURN RIGHT TO ROSSING INGAGANE RIVER TO ROBOT PROCEED STRAIGHT TO AND RIGHT INTO ALLEN STREET TO ALLEN STREET ENTER NEWCASTLE. ER STREET PROCEED ACROSS



This gazette is also available free online at www.gpwonline.co.za

		transport			GAZETTE
		Department:	_		LGKZNG63-2017-
and the		Transport			MAR
100000	and State	Province of KwaZulu-Na	tal		REGION: ALL
12.20	JOBSTO	WN / EMASONDEZA ROU	ſE.		
	LEFT JOE RIVER, V HOSTEL, AMHLOP SHOPRIT ROUTE T STRAIGH INTERSE STRAIGH IKHWEZI ENTER M	STOWN SCHOOL AND IS IA MASKRAAL PROCEED VIA ISCOR HOSTEL (ING HE, TURN RIGHT AT COR E CHECKERS ENTER CH O MASONDEZA. ALTERN, IT VIA CHECKERS SHOPP CTION PROCEED STRAIG IT VIA SECTION 1 TAXI RA SECTION, VIA MADADEN	WN, TURN RIGHT ON ROAD I IKHALISEZWE S. PRIMARY SO STRAIGHT, ENTER SECTION I DAYI HOSTEL) PROCEED STR NER HOUSE KWAMDLALOSE ECKERS APPROVED TAXI RAI AIVE ROUTE FROM KWAMDLA ING CENTER, VIA SECTION 3 HT VIA KWASIBALI TURN LEF NK VIA EKHUZANI, VIA EMBO POLICE STATION AT THE RC RE OFFICE PARKING AND LO	CHOOL, PROCEE MADADENI, TUR RAIGHT TURN LE PROCEED STRA NK OFF-LOAD A ALOSE CORNER CLINIC, TURN R T AT METHODIS NGOLWENI, VIA DBOT TURN LEF	ED ACROSS THEKU N RIGHT AT ISCOR FT AT EMATSHENI NGHT TURN LEFT ND RETURN WITH SAME HOUSE PROCEED IGHT AT ROAD T CHURCH PROCEED BP GARAGE, VIA
12.21	SIBHASH	A (KILBARCHAN).			
			URN LEFT INTO TERMINUS S STREET, AND TURN RIGHT /		
	ALTERNA	ATIVE.			
	STREET, ALLEN S RETURN RETURN RETURN STRAIGH	TURN LEFT AT HOSPITAL TREET, PROCEED TURN I SAME ROUTE ACROSS N SAME ROUTE TURN LEF SAME ROUTE TURN LEF IT INTO INGAGANE TOWN	URN RIGHT AT TERMINUS ST VIA PROVINCIAL HOSPITAL RIGHT INTON11 LADYSMITH F 11, LEFT INTO KILBARCHEN V INTO INGAGANE ROAD, TUF , AT BUTHELEZI STREET VIA SHIP TURN LEFT INTO INGAG TURN WITH SAME ROUTE TO	NEWĆAŠTLE PR ROAD, TURN RIG VILLAGE, TURN I RN LEFT TO KILB OLD POWERST GANE CLUB INTC	ISON TURN RIGHT INTO HT TO INDIAN VILLAGE LEFT AT 4TH AVENUE ARCHEN GOLF CLUB ATION. PROCEED
	ALTERNA	ATIVE.			
	VOORTR SUTHERI HOSPITA LEFT EN KARBOC ENTER V TO NEW(	EKKER STREET, TURN RI LAND STREET VIA PICK N L STREET PROCEED STR TER N11 TURN RIGHT INT HEM VIA KARBOCHEM PR EZIBUHLE SETTLEMENT	RANK PROCEED ACROSS TEF GHT AT KIRKLAND STREET, F PAY SHOPPING CENTER VIA AIGHT TURN RIGHT ALLEN S O P483 ROAD TO MADADENI, OCEED STRAIGHT VIA ROY F KNOWN AS EMPONGPONGW RANK. ALTERNATIVE TO ROL VEZIBUHLE.	PROCEED STRA TECHNIKON SA TREET VIA ARB OSIZWENI AND POINT CEMETER VENI) RETURN W	GHT TURN LEFT AT TURN LEFT AT DR PARK SUBURB, TURN UTRECHT, TURN RIGHT IY, PROCEED STRAIGHT ITH THE SAME ROUTE



NEWCASTLE TAXI RANK. RETURN SAME ROUTE TO P1 SECTION7.



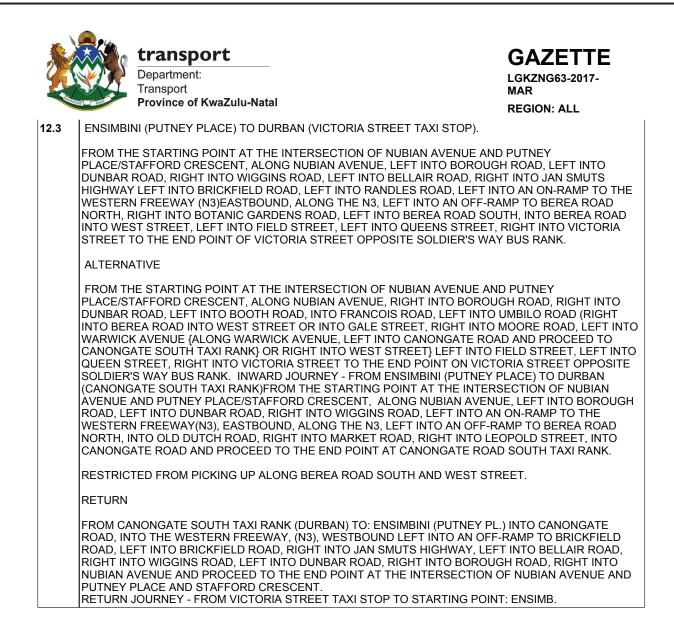
## transport

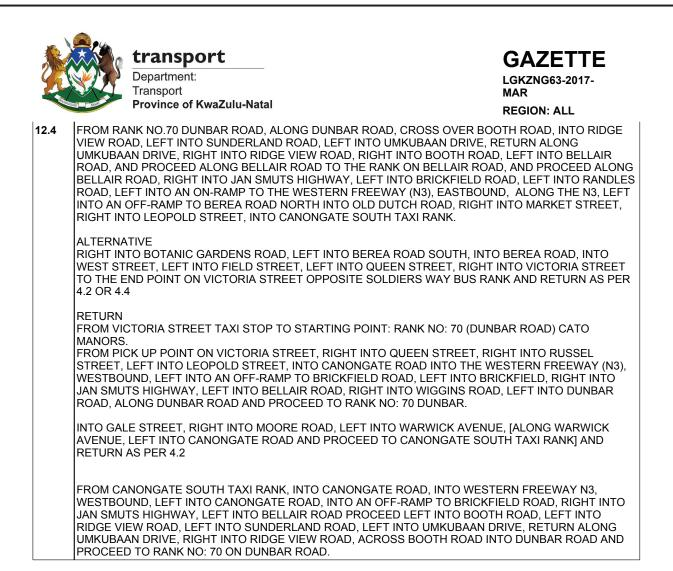
Department: Transport Province of KwaZulu-Natal GAZETTE LGKZNG63-2017-

MAR

		President of Keys Zalas Natal	MAR
	SAME SAME	Province of KwaZulu-Natal	REGION: ALL
12.25	VOORTRE STRAIGH <sup>-</sup> VIA OSIZV PROCEED NQUTHU,	EKKER STREET, TURN LEFT AT KIRKLAND STF T, VIA ARBOR PARK SUBURB. TURN LEFT ENT WENI TO UTRECHT, TURN RIGHT AT UTRECHT D STRAIGHT AT BLOOD RIVER PROCEED STR/	ROAD INTERSECTION ENTER ROAD R34 ROAD. AIGHT ACROSS R33 ROAD ENTER P54 ROAD TO RE PROCEED STRAIGHT ON THAT ROAD ENTER
12.26	VOORTRE STRAIGH <sup>-</sup> ROAD VIA ROAD. PR	EKKER STREET, TURN LEFT AT KIRKLAND STF T, VIA ARBOR PARK SUBURB, TURN LEFT ENT \ OSIZWENI ROAD TO UTRECHT, TURN RIGHT	AT UTRECHT ROAD INTERSECTION ENTER R34 ROAD PROCEED ACROSS R33 ROAD ENTER P54
12.27	VOORTRE ALLEN ST PROCEEE ROAD INT R33 ROAE PROCEEE	TERSECTION ENTER R34 ROAD PROCEED STA D AND R34 PROCEED STRAIGHT TO VRYHEID, D STRAIGHT ENTER R33 ROAD TO PAULPIETE	EFT AT KIRKLAND STREET, TURN RIGHT AT SUBURB, TURN LEFT ENTER N11 ROAD WENI TO UTRECHT, TURN RIGHT AT UTRECHT RAIGHT, TURN LEFT AT BLOOD RIVER ENTER TURN LEFT AT STILWATER BP GARAGE
12.28	KIRKLANE PARK SUE OSIZWEN STRAIGH <sup></sup> STRAIGH <sup></sup> PROCEEE INTERSEC	WCASTLE TAXI RANK PROCEED STRAIGHT AND STREET TURN RIGHT AT ALLEN STREET (MA BURB TURN LEFT ENTER N11 ROAD, PROCEE II, UTRECHT TURN RIGHT AT UTRECHT ROAD T TURN LEFT AT BLOODRIVER ROAD INTERSE T TO STILWATER BP GARAGE TURN RIGHT AT O ON R34 TO BHEKZULU TOWNSHIP ENTER RE CTION ENTER REE ROAD TO MAGUDU, TURN I ONGOLA TAXI RANK RETURN SAME ROUTE TO	AIN STREET) PROCEED STRAIGHT TO ARBOR D STRAIGHT TURN RIGHT INTO R483 TO INTERSECTION ENTER R34 ROAD PROCEED ECTION ENTER R33 AND R34 PROCEED CROSS ROAD BEFORE REACHING VRYHEID 59 ROAD TO LOUWSBURG TURN LEFT AT ROAD LEFT ENTER N2 ROAD PROCEED STRAIGHT
12.29	TURN LEF PARK SUE R621 ROA	AD TO SKOBARIN SETTLEMENT PROCEED STR IRN LEFT TO DANNHAUSER APPROVED TAXI F	EN STREET PROCEED STRAIGHT TO ARBOR O STRAIGHT TO BALLENGICH TURN LEFT INTO RAIGHT TURN RIGHT ENTER DANNHAUSER
12.30	STRAIGH STRAIGH RANK PR LEFT AT L GARAGE, ROBOT, T INGAGAN (MATUKU ROAD N1 PROCEEE VOORTRE	T VIA METHODIST CHURCH VIA SECTION 1 CL ROCEED STRAIGHT, TURN LEFT AT KWAMAVU LUTHERAN CHURCH PROCEED STRAIGHT, TU VIA AMAJUBA DISTRICT OFFICE IKHWEZI SEC TURN RIGHT TO INGAGANE INTERSECTION, TU E RIVER VIA RAILWAY STATION MATUKUSA N SA) ROBOT PROCEED STRAIGHT VIA RAILWA 1 AND TURN RIGHT INTO ALLEN STREET TO N O N ALLEN STREET ENTER NEWCASTLE, TUP	SIDE HOUSING AT FOUR WAY STOP PROCEED INIC AND TAXI RANK, TURN RIGHT AT SECTION 1 SO CORNER HOUSE PROCEED STRAIGHT, TURN RN RIGHT EMBONGOLWENI CHURCH, VIA BP CTION AND VIA SAPS STATION MADADENI AT JRN RIGHT AT THE ROBOT CROSSING EW TOWNSHIP AT KEYWAY MOTORS
	NEWCAST ENGINE G TESTING HARDING INTO ALLE VOORTRE	STATION, TURN RIGHT ENTER HARDWICK ST	ERING INDUSTRY. PROCEED STRAIGHT VIA AIGHT, TURN RIGHT AT ROBOT VIA KARDBRO REET, TURN LEFT AT KINGS HOTEL INTO AT BP GARAGE AND BRAD LOWS FURNISHERS, AT KIRKLAND STREET, TURN RIGHT INTO B TERMINUS STREET ENTER NEWCASTLE

		transport Department: Transport Province of KwaZulu-Natal		l	GAZETTE LGKZNG63-2017- MAR REGION: ALL
1)	Application N	Number: APP0086250	2)	Gazette Number: LGK	ZNG63-2017-MAR
3)	Applicant: LS ID NO. 87030 Association:		4)	Applicant Address: 20 SWINTON ROAD BLOCK N UNIT 45 DURBAN KWA-ZULU NATAL 4052	
5)	Existing Lice ID NO. 50091	ence Holder: MP NGUSE 95387085	6)	Existing Licence Hold 20 SWINTON ROAD BLOCK N 9 MOBENI 4052	ler Address:
7)	Type of appli	ication: NORMAL TRANSFER	8)	Operating Licence Nu LGKZN1303000751	mber:
9)	Vehicle Type	: MINIBUS	10)	1 X 15 (SEATED) + 0 (	STANDING)
11) 12.1		BAN CENTRAL ANK NO.70 (DUNBAR ROAD) CATO MANOR			
	BELLAIR I ROAD, LE LEFT INT( ROAD, RI PROCEEL CANONG, CATO MA OFF-RAM LEFT INT( ROAD AN LEFT INT( STREET, OFF-RAM LEFT INT( ROAD AN	NK NO.70 ON DUNBAR ROAD, ALONG DUN ROAD, RIGHT INTO JAN SMUTS HIGHWAY, FT INTO AN ON-RAMP TO THE WESTERN I O AN OFF-RAMP TO BEREA ROAD NORTH, GHT INTO MARKET ROAD, RIGHT INTO LEG D TO THE END POINT AT CANONGATE SOL ATE ROAD SOUTH TAXI RANK (DURBAN) T NOR. INTO CANONGATE ROAD, INTO WES P TO BRICKFIELD ROAD, LEFT INTO BRICK D BELLAIR ROAD, RIGHT INTO WIGGINS R D PROCEED TO RANK NO:70 ON DUNBAR P TO STARTING POINT: RANK NO:70 (DUN A STREET, RIGHT INTO QUEEN STREET, RI INTO CANONGATE ROAD, INTO THE WEST P TO BRICKFIELD ROAD, LEFT INTO BRICK D PROCEED TO RANK NO:70 ON DUNBAR P TO BRICKFIELD ROAD, LEFT INTO BRICK D BELLAIR ROAD, RIGHT INTO WIGGINS R D D BRICKFIELD ROAD, LEFT INTO BRICK D BELLAIR ROAD, RIGHT INTO WIGGINS R D PROCEED TO RANK NO:70 ON DUNBAR	LEFT FREEV ALON OPOLI JTH TA O STA TERN GTELL OAD, I ERN I KFIELL OAD, I ROAL	INTO BRICKFIELD ROA WAY, (N3), EASTBOUNE IG BEREA ROAD NORT D STREET, INTO CANO AXI RANK. RETURN JOI ATING POINT: RANK N FREEWAY (N3), WEST D ROAD, RIGHT INTO J/ LEFT INTO DUNBAR RC D, RETURN JOURNEY - F ROAD, CATO MANOR.FF NTO RUSSEL STREET, FREEWAY (N3) WESTBO D ROAD, RIGHT INTO J/ LEFT INTO DUNBAR RC D.	AD, LEFT INTO RANDLES D, (N3), ALONG THE N3, H, INTO OLD DUTCH NGATE ROAD AND URNEY - FROM IO:70 (DURBAR ROAD) BOUND, LEFT INTO AN AN SMUTS HIGHWAY, DAD, ALONG DUNBAR FROM VICTORIA STREET ROM PICK UP POINT ON LEFT INTO LEOPOLD OUND, LEFT INTO AN AN SMUTS HIGHWAY, DAD, ALONG DUNBAR
12.2	TAXI STO FROM RA BELLAIR I ROAD, LE INTO AN ( ROAD SO STREET F SOLDIER: ALTERNA FROM RA FRANCOI GALE STF LEFT INT( WEST STI TO THE E	JOURNEY- FROM RANK NO. 70 (DURBAR R P) NK NO.70 ON DURBAR ROAD, ALONG DUN ROAD, RIGHT INTO JAN SMUTS HIGHWAY, FT INTO AN ONRAMP TO THE WESTERN F OFF-RAMP T BEREA ROAD NORTH, RIGHT UTH, INTO BEREA ROAD, INTO WEST STR RIGHT INTO VICTORIA STREET TO THE EN S 'WAY BUS RANK. TIVE - ROUTE NK NO.70 ON DUNBAR ROAD ALONG DUN S ROAD, LEFT INTO UMBILO ROAD [RIGHT REET, RIGHT INTO MOORE ROAD, LEFT IN O CANONGATE ROAD AND PROCEED TO CREET] - LEFT INTO FIELD STREET, LEFT II IND POINT ON VICTORIA STREET OPPOSIT	IBAR I LEFT REEV INTO EET L D OF BAR F INTO TO W/ CANOI NTO C	ROAD, RIGHT INTO WIG INTO BRICKFIELD ROA VAY (N3), EASTBOUND, BOTANIC GARDENS RG EFT INTO FIELD STREE POINT ON VICTORIA ST BEREA ROAD INTO WE ARWICK AVENUE (ALON NGATE SOUTH TAXI RA UEEN STREET, RIGHT LDIERS WAY BUS RANK	GGINS ROAD, LEFT INTO AD, LEFT INTO RANDLES ALONG THE N3, LEFT OAD, LEFT INTO BEREA ET LEFT INTO QUEENS TREET OPPOSITE TH ROAD INTO EST STREET OR INTO NG WARWICK AVENUE, NK} OR {RIGHT INTO INTO VICTORIA STREET K.





	<b>transport</b> Department:         Transport         Province of KwaZulu-Natal		GAZETTE LGKZNG63-2017- MAR REGION: ALL
1)	Application Number: APP0086255	2)	Gazette Number: LGKZNG63-2017-MAR
3)	Applicant: N DLADLA ID NO. 7709240583087 Association: NONGOMA TAXI ASSOCIATION	4)	Applicant Address: PO BOX 1851 NONGOMA 3950
5)	Existing Licence Holder: HE DHLADHLA ID NO. 2901045146088	6)	Existing Licence Holder Address: P.O. BOX 1851 NONGOMA
			3950
7)	Type of application: NORMAL TRANSFER	8)	Operating Licence Number: LGKZN0803000737
9)	Vehicle Type: MINIBUS	10)	1 X 15 (SEATED) + 0 (STANDING)
· ·	Region: ZULULAND		
12.1	PROCEED ALONG R66 AND PASS ULUNDI AND M PROCEED INTO R34 AND PASS NDUNDULU AND ESHOWE TOWN TURN LEFT TO TOTAL GARAGE UP WILL BE MADE). PROCEED ALONG R66 AND MADE), AND PROCEED TO DOKODWENI N2 ON-1 THROUGH UMVOTI PLAZA AND PASS BALLITO A NO PICKUPS), AND PROCEED ALONG M4 TO DU SOLDIERS WAY (DROP OFF AT THE KINGS GATE WARWICK AVENUE, TURN RIGHT AND (DROP C/ ALBERT ROAD AND TURN RIGHT AND (DROP C/ ALBERT ROAD AND TURN RIGHT TO UMNGENI F APPROVED TAXI RANK. OFF LOAD, LOAD AND R ALTERANTIVE ROUTE FROM APPROVED TAXI RANK IN NONGOMA FOL PROCEED ALONG N2 TOLL ROAD THROUGH UM TO UMNGENI ROAD, TURN LEFT AND DROP OFF ROAD AND DROP OFF AT KING'S GATE AND PROVE ALTERNATIVE ROUTE FROM APPROVED TAXI RANK IN NONGOMA, PROCEED ALONG N3, EXIT TO M13. DROP-OFF / AVENUE, INTO ALICE ROAD (DROP WILL BE MAD RANK AT OSBORNE STREET AND RETURN ALOT	MELMOTH TURN RI (WHICH I PASS GIN RAMP TUR RAMP TURN RBAN INT E), TURN I AN BE MA ROAD, AN ETURN A LOW ROU IVOTI PLA SAT THE I OCEED TO AT ENGEN DE AT GRI NG ROUTI	I (NO DROP OR PICK UP WILL BE MADE). GHT INTO R66 AND PASS ESHOWE. FROM IS REFRESHMENT AREA. NO DROP OR PICK IGINDLOVU (NO DROP OR PICK UP WILL BE RN RIGHT AND JOIN N2 TOLL ROAD, PASS I INTO RIGHT INTO M4 (DROP MAY BE MADE, O ORDINANCE ROAD, TURN LEFT INTO RIGHT INTO LEOPOLD ROAD REACHING DE AT MARKET, NO PICK-UPS. PROCEED TO D EXIT LEFT TO OSBORNE STREET AT THE LONG THE FORWARD ROUTE IN REVERSE. JTE AS PER NO.1 ABOVE UP TO BALLITO, IZA AND EXIT TO R102 AT THE GATEWAY MALL DURBAN STATION, PROCEED TO LEOPOLD .ONG AS DETAILED ABOVE. O N2 TOLL ROAD, EXITING LEFT INTO N3. N GARAGE, CROSS OVER TO WARWICK EY STREET), PROCEED TO AN APPROVED E NUMBER 1 ABOVE.
12.2	ONLY), AND TURN LEFT INTO R69, AND CROSS AND BLOOD RIVIER T-JUNCTION TURN RIGHT IN CAN BE MADE ONLY). PROCEED ALONG R34 AN AND PROCEED TO NEWCASTLE, INTO NEWCAS THE FORWARD ROUTE IN REVERSE.	OVER TO ITO R34 F D PASS C TLE TAXI	R33 ALONG VRYHEID. PROCEED ALONG R33 PROCEED ALONG R34 TO UTRECHT (DROP DSIZWENI AND MADADENI (NO DROP ONLY) RANK. OFF LOAD, LOAD AND RETURN ALONG
12.3	FROM NONGOMA TAXI RANK, TURN LEFT INTO I BE MADE ONLY), PROCEED ALONG R618 AND T TAXI RANK. OFFLOAD, LOAD AND RETURN ALON	URN LEFT	INTO R69, PROCEED ALONG TO VRYHEID
12.4	(DROP CAN BE MADE), AND PROCEED TO MAGU ALONG N2 ROAD, ENTERING TOWN, AND TURN OFF-LOAD, LOAD AND RETURN ALONG FORWAR	JDU ÁLON RIGHT TO RD ROUTE	NG R66, AT THE T JUNCTION TURN LEFT O THE APPROVED TAXI RANK IN PONGOLA. E IN REVERSE.
12.5	FROM NONGOMA TAXI RANK, TURN LEFT TO MA RIGHT ALONG R618 AT SIPHAMBANWENI, TURN UPS IS MADE SUBJECT TO CONDITION 5 BELOW N2 TO MKHUZE MAIN ROAD AND TURN LEFT TO LOAD RETURN ALONG THE FORWARD ROUTE II	LEFT ALC V), PROCE APPROV	DNG P234, AND PASS EKUTHOKOZENI (PICK- EED ALONG P234 TO N2 AND CROSS OVER TO ED TAXI RANK AT MKHUZE. OFFLOAD AND

No.	<u>e</u> r4	4		
		<b>transport</b> Department: Transport		GAZETTE LGKZNG63-2017- MAR
	SAULE SAULE	Province of KwaZulu-Natal		REGION: ALL
12.6	R618, ANI MATUBAT IS MADE,	D PASS ALONG BUXEDEN AND TUBA, AT THE N2 JUNCTION, TU NO PICKUPS). PROCEED ALON AND PROCEED TO 'A' RANK. OF	TO THE MAIN ROAD AT THE JUNC HLABISA (NO PICK AND DROP MAD RN RIGHT INTO N2 AND PROCEED G R34 TO EMPANGENI AND DROP ( F-LOAD, LOAD AND RETURN ALON	E), PROCEED TO TO RICHARDS BAY (DROP OFF ONLY PASSENGERS AT
	FROM NC PROCEEL	D TO MELMOTH ALONG R66 ANI LU (DROP ONLY), AND PROCEE	HT ALONG R66 AND PASS ULUNDI ( D DROP WILL BE MADE ONLY. PRO D ALONG R34 TO EMPANGENI. OFF NG THE FORWARD ROUTE IN REVE	CEED ALONG R34 TO LOAD AND LOAD AT
12.7	ALONG R BLOOD R UP OR DF VOLKRUS STANDEF INTO N3 S BOKSBUF TURN LEF AND TUR	618 INTO R69. PROCEED ALONG IVIER T JUNCTION TURN RIGHT ROP WILL BE MADE). AT NEWCA ST (REFRESHMENT POINT) (NO RTON, HEIDELBERG AND BALFC SUBWAY AND TURN RIGHT INTO RG, VOSLOORUS (NO PICK OR I FT INTO RISSIK STREET, INTO V	I, TURN LEFT AT JUNCTION, TURN I G R69 AND PASS VRYHEID AND CR INTO R34, AND PASS UTRECHT AN STLE TURN RIGHT INTO N11. PROO PICK UP PICK), TURN LEFT INTO R2 UR (DROP CAN BE MADE, NO PICK O N3. PROCEED ALONG N3 TO JOH/ OROP) AND TURN LEFT INTO M2. PF /OLMARANS STREET, TURN RIGHT XI RANK. OFFLOAD AND LOAD AND	OSS OVER INTO R33; AT ND NEWCASTLE (NO PICK CEED ALONG N11 TO 23 AND PROCEED TO S UPS), AND PROCEED ANNESBURG, AND PASS ROCEED ALONG M2 AND INTO WANDERERS STREET
12.8	HOLINYO RETURN TO KWA-I KWA-GOM TO R66. F AND RET AREA AN	KA (DROPPING ONLY), TURN LE TO R66, PROCEEDING ALONG F MINYA AREA, INTO R618, TURN MONDO AREA, TURN LEFT ALON PROCEED ALONG R66 TO ESIGA URN TO R66. PROCEED ALONG D UKHUKHO AND RETURN TO F	MA, TURN RIGHT INTO R66, PROCE FT TO L428 TO EZIMPISINI AREA (E R66 TO DENGE AREA (DROP ONLY) RIGHT TO NONGOMA TOWN 2 INTC IG D1818 AND PROCEED TO KWAM NGENI AREA AND TURN RIGHT INT R66 TO MFEMFENI AREA, TURN LE R66. PROCEED ALONG R66 TO KWA TURN ALONG THE FORWARD ROU	DROPPING ONLY) AND ), TURN RIGHT INTO D1819 ) R66 AND PROCEED TO IPUNZA AREA AND RETURN TO D1821 TO PHANGODE IFT INTO P703 TO MATHENI -MUSI AREA AND TO
12.9	TURN LEI BACK INT MPUMAL/ D1903 TC HLAMBAN	T INTO D1810 TO MAPHOPHOM O D1810. PROCEED ALONG D18 ANGA AREA AND RETURN BACK DABHAZI AREA AND RETURN E NYATHI AREA, INTO R618 AND F	A, TURN LEFT INTO MAIN ROAD, I IA. TURN LEFT INTO D1855 TO EKU 310 AND TURN RIGHT INTO D1853 T KINTO D1810. PROCEED ALONG D1 BACK INTO D1810. PROCEED ALON PASS HLABISA AND PROCEED TO M RN ALONG THE FORWARD ROUTE I	VUKENI AREA AND RETURN O SHELEZA AND PASS 810 AND TURN LEFT INTO IG D1810 AND PASS IAPHOPHOMA APPROVED
12.10	TO ESIKI	HOKHWANENI, TURN RIGHT INT	MA, INTO R618, AT ESIPHAMBANWI O R618. AT ODUSHWINI AREA TURI NTO D1810, TURN RIGHT INTO R66	N RIGHT INTO D1856 TO
	FROM AP D1857 TO TURN LEI	DONGOTHULI AREA, AND RET T INTO D2032 TO MTHWADLAN	MA UP TO R618 PROCEED TO DUSI JRN BACK TO R618 AND PROCEED A AREA AND RETURN BACK INTO F ONG THE FORWARD ROUTE IN REV	TO ESINKONKONKO AREA, R618 TO BUXEDEN TAXI
12.11	11. FROM	NONGOMA TO USUTHU.		
	TO D1821		MA TURN LEFT INTO R66, AT ESIGA NTO D1820 TO USUTHU APPROVED RD ROUTE IN REVERSE.	

			<b>transport</b> Department: Transport			GAZETTE LGKZNG63-2017- MAR
	SUBJECT SUB		Province of KwaZulu-Natal			REGION: ALL
1)	Applica	tion N	umber: APP0086247	2)		Gazette Number: LGKZNG63-2017-MAR
3)	ID NO.	61101 ation:	M MCHUNU 85640084 UMZIMKHULU TAXI OWNERS N	4)		<b>Applicant Address:</b> PO BOX18490 DALBRIDGE 4014
5)			nce Holder: D A MCHUNU 55286082	6)		Existing Licence Holder Address: P.O. BOX 18490 DALBRIDGE DURBAN KWA-ZULU NATAL 4014
7)	Type of	i appli	cation: DECEASED TRANSFER	8)		Operating Licence Number: LKNKZN0146264
9)		•••	: NOT AVAILABLE	10	)	1 X 15 (SEATED) + 0 (STANDING)
11)	Region	: SISC	DNKE			
12.1	DEP Fron Loca	n Umz ation p	roceed and turn right join R56 pass V	pass Clydeso Vimpy,procee	dale ed j	TIELE e proceed and pass Ibisi Township,Rietvlei join Hope Street proceed and turn left join R56 atiele taxi Rank and return on the same route.
12.2	<ul> <li>ROUTE 11         UMZIMKHULU TO DURBAN         Umzimkhulu Taxi Rank turn left join R56 proceed pass lxopo pass Richmond proceed and turn right join Umlaas         road and join N3 pass Camperdown pass Marian Hill Toll Plaza proceed and turn left to M1 Richmond Road off         ramp turn left to Richmond Road proceed join M31 Old main Road (drop off) and proceed and turn right to         Crompton Road turn left to M13 proceed and turn right to Berea Road join West Street and turn left to Brook Road         and turn to Durban Theatre Lane Taxi Rank.     </li> <li>PINETOWN ALTERNATIVE ROUTE         from Umzimkulu Taxi Rank turn right to M31 Old main Road (drop off proceed and turn right to Crompton turn         left to M13 proceed on M13 turn left to M31 Old main Road (drop off proceed and turn right to Crompton turn         left to M13 join N3 proceed turn right to Berea Road join West Street and turn right to Crompton turn         left to M13 join N3 proceed turn right to Berea Road join West Street and turn right to Crompton turn         left to M13 join N3 proceed turn right to Berea Road join West Street and turn left to Brook road and turn right to         Durban Theatre Lane Taxi Rank.     </li> <li>RETURN ROUTE         From Theatre Lane Taxi Rank join West Street turn left to russell Street turn left to Pine Street join N3 pass         marian Hill, pass Camper down turn left to Umlaas Road turn left to r56 pass Richmond pass lxopo proceed turn         right to Umzimkhulu Taxi Rank.     </li> </ul>					a proceed and turn left to M1 Richmond Road off oad (drop off) and proceed and turn right to a Road join West Street and turn left to Brook Road Richmond turn right to Umlaas road join N3 take (drop off proceed and turn right to Crompton turn Street and turn left to Brook road and turn right to ell Street turn left to Pine Street join N3 pass
12.3	3 ROUTE 12 DEPARTURE FROM:UMZIMKULU TO DESTINATION:UMTATA From Umzimkulu Taxi rank turn right join R56 pass Clydesdale Location proceed and pass Ibisi Location proceed and pass Rietvlei Location and Hospital proceed and turn left join N2 pass Mt Ayliff pass M.T. Frere. There are drop offs, pass Qumbu .there are drop offs proceed and pass Tsolo Branch proceed pass North Crest Cross Umtata Bridge proceed and turn right join Eagle Street to Umtata Main Taxi rank and return on the same route.					
12.4	DEP Fron Thor Lang	n Umz nville	IRE FROM:UMZIMKHULU TO DEST imkhulu Taxi Rank turn left join R56 p proceed and join Alexander proceed ele Street proceed turn left join Bosch	bass Ixopo pi turn left join	roce Chi	ERMARITZBURG eed and pass richmond proceed and pass ief Albert Street proceed turn right join hoprite Pietermaritzburg taxi rank and return on the

	transport         Department:         Transport         Province of KwaZulu-Natal	GAZETTE LGKZNG63-2017- MAR REGION: ALL		
12.5	ROUTE 16 DEPARTURE FROM:UMZIMKULU TO DESTINATION:KOKSTAD From Umzimkulu Taxi Rank turn right join R576 proceed and pass Clydsdale J.S.s. proceed pass Rietvlei Location proceed and pass,Ngqumarheni juctionproceed and Wimpy proceed and join Hope Street proceed turn right join Dower Street to Koksta same route.	turn right join R56,pass		
12.6	ROUTE 17. DEPARTURE FROM:UMZIMKHULU TO DESTINATION:IXOPO From Umzimkhulu Taxi Rank turn left join R56 proceed and pass Carisbrook Statior Hopewell Branch and turn left join Margaret Street pass Ixopo High School proceed to Ixopo Taxi Rank and return onthe route. N.B:THERE ARE PICK-UPS AND DROP-OFFS ALONG THE WAY.	n proceed and pass and and pass KFC and turn right		
12.7	ROUTE 18 DEPARTURE FROM UMZIMKULU TO DESTINATION :HARDING From Umzimkulu Taxi Rank turn right join R56 proceed and pass Clydesdale proceed and pass Ibisi Township proceed and pass Rietvlei Secondary senior Secondary School proceed and turn right to Rietvlei Taxi rank and Hospital there are drop-off and pick-ups return back and turn right join R56 proceed ABND turn left at Magalela join N2 drop -off and pick-ups proceed and turn right join marchison Street and cross Masgrave Street proceed and turn left join Field Street to Harding Taxi rank and return on the same route.			
12.8	ROUTE 19 DEPARTURE FROM UMZIMKULU TO DESTINATION RIETVLEI From Umzimkhulu Taxi Rank turn right join R56 proceed and pass Clydesdale pass are drop-offs & pick-ups pass Stral Hoek Branch (Drop-off& pick-ups) proceed to elu pick-offs & pick-ups) process to KwaZulu and Slovas (drop-offs&pick-ups) process to are drop-offs&pick-ups proceed and cross Matugulu Bridge to Mlozana J>S.S.(drop cross Ibisi Location to Esimpintshweni &Esihlahleni (drop-offs & pick-ups) proceed & Kokshill Stop(drop-off&pickups))proceed to KwaNkosi Stop (drop-off & pickups) proceed dropoffs&pick-ups) process & pass Grave Yard to Pholapaki& Mahobe Branch(drop- pass Kwanobila School & Rietvlei J.S.S. proceed and cross Donkerhoek Bridge & p Branch turn right Taxi Rank and return on the same route.	uthumeni there are drop-offs & Duze Duze & S.Damoyi there -offs &pick-ups) proceed and & Cross Elucingweni Bridge to ceed to KwaNkosi Stop -offs&pick-ups))process and		

		Department: Transport Province of KwaZulu-Natal			GAZETTE LGKZNG63-2017- MAR REGION: ALL
1)	Applicati	on Number: APP0086283	2)	Gazette Number: LG	KZNG63-2017-MAR
3)	ID NO. 62	: PJ NXUMALO 04130638085 on: MONDLO & DISTRICT TAXI OWNERS TION	4)	Applicant Address: P.O BOX 874 MONDLO	
				3105	
5)		Licence Holder: S NXUMALO 09096942080	6)	Existing Licence Hol P O BOX 874 EMONDLO, VRYHEID KWAZULU-NATAL KWA-ZULU NATAL 3105	
7)	Type of a	pplication: DECEASED TRANSFER	8)	Operating Licence N	umber: LKNKZN0142102
9)		ype: NOT AVAILABLE	10)	1 X 15 (SEATED) + 0	(STANDING)
11)		ULULAND			
12.1	MONE Startin turn le Churcl Deputa Utrech procee Hospit Street,	LO TO VRYHEID g Point: Mondlo Taxi Rank, turn right to 3rd Ave t to R34, turn right to Crescent Street, pass Mp o Street, delivering passengers to Masons Stre asie Street, West Street, Emnet Street, Park St t Street, turn right to Shoprite Taxi Rank, secor ded to East Cross South Street, Uitlander, Her al and prison, back to East Street, turn right to right Shoprite Taxi Rank, back to Mondlo along	oofini Sec et, East S reet, Edw nd route e ren, Afrika Hlobane S	ondary School, pass Vry street, High Street, Presi ard Street, back to Chur intering Vryheid, from R iner, Boren, Market Stre Street, Small Street, Lar	/heid Station, proceed to dent Street, Landros Street, rch Street and Cross 34, pass Lake Side, et, Utrecht to Vryheid
12.2	MONE Startin Store,	E 6. LO TO NQUTU g Point: Mondlo Taxi Rank, left to 3rd Avenue t pass Ntababomvu, turn left to P54, proceed to ne route			
12.3	MONE From I D1360	E 9. LO TO MHLONGO FARM /londlo Taxi Rank, pick up passengers, turn rig , left to D238, continue to Mhlongo Farm Taxi F ne routes			
12.4	MONE From I P199,	E 11. LO TO MVUNYANE /londlo Taxi Rank, load passengers, right to 3rd left to D1303, turn right to D1309, left A3470 to ank, the same routes	d Avenue Mvunyar	, turn left to Gobinsimbi ne, off load and load pas	Street, join P258, left to ssengers, return to Mondlo

		<b>transport</b> Department: Transport <b>Province of KwaZulu-Natal</b>		<b>GAZETTE</b> LGKZNG63-2017- MAR REGION: ALL
1)	Application	Number: APP0086073	2)	Gazette Number: LGKZNG63-2017-MAR
3)	Applicant: L ID NO. 7406 Association ASSOCIATIO	040484083 : AMANGWE-BHEKUZULU TAXI	4)	Applicant Address: P O BOX 71 LOSKOP KWAZULU-NATAL 3330
5)	Existing Lic ID NO. 7102	ence Holder: MF ZONDO 095449085	6)	Existing Licence Holder Address: P O BOX 71 LOSKOP KWAZULU-NATAL 3330
7)	Type of app	lication: DECEASED TRANSFER	8)	<b>Operating Licence Number:</b> LGKZN0303000609
9)	Vehicle Type	e: MINIBUS	10)	1 X 14 (SEATED) + 0 (STANDING)
11)	Region: UTH	IUKELA		
	EMANGV MJWAEL BONKUH MAYISEL FROM ES BOTTLE MOYENI,	I & MOYENI D214, DLANGALAIA STORE, ( LE HIGH SCHOOL, BATA CO GO TO KWA A BOTTLE STORE GO TO P10 TOBROOM STCOURT TOWN PICK UP AT TAXI RANK	1252. MC Chothw Mdakan Icliffe , Alexa At Jaft <i>i</i>	DTEL A1310 NKOMAKAZINI VIA BLOSE D1252, /ANE PRIMARY SCHOOL, MDUNTSHINI, NE, LINDOKUHLE STORE, JAFTA STORE, TO ALEXANDR STREET INTO TAXI RANK. NDRA STREET, JOIN P10 TO MAYISEIA A STORE, LINDOKUHLE, BATA CO, JOINP214
12.2		MANGWE TAXI RANK TO POINTS WITHIN DOWN OF PASSENGERS EN ROUTE.	THE PR	OVINCE OF KZN ONLY. NO PICKING UP OR
12.3	PASSEN TAKE RIC	GHT TO EMMAUS TAXI RANK, OFFLOADIN	LEFT TO NG, LOA	T TO P10, LOADING AND OFFLOADING O EMMAUS HOSPITAL, OFFLOADING ONLY, DING PASSENGERS AND RETURN, FROM O AMANGWE TRIBAL COURT TAXI RANK.
12.4	FROM MI BUTHELE JAFTER	MENI TO ESCOURT. NGONYAMENI PASS KWAMAQWE TURN I EZI GARAGE, MGANGENI AND OFF LOAD	RIGHT T AT BAT MERLY	O JOIN D1282, PICK UP AT MADIPHIRI, A SHOE COMPANY, LINDOHUHLE STORE, JOIN BROOMDIFF ROAD TO ALEXANDRA
12.5	LOSKOP	TO DRAKENSBURG SUN.		
	SAVEMO LEFT TO TO JOIN	RE, BONKHULE HIGH SCHOOL, MJUREY JOIN R600, LOADING AND OFF LOADING SOUTHERN SUN ROAD.	ELI PRIM	FT TO JOIN D128, TURN RIGHT TO CHURIC, MARY SCHOOL, BHENGU STORE AND TURN IS HOTEL, CHAMPAGNE SPORT, TURN RIGHT
12.6	NGONYA	MENI TO ESTCOURT.		
	KWAMTH OFFLOAI ROSEDA	LE, DRYCOTT, TENSION, MORLEGH, JOII	AYISELA OMPAN N BROOI	A BOTTLE STORE, TURN RIGHT TO P10, Y, LINDOKUHLE STORE, JAFTER STORE,

		transport		GAZETTE
Se.		Department: Transport		LGKZNG63-2017- MAR
- Andrews	ALL AND A	Province of KwaZulu-Nata	I	REGION: ALL
12.7	LOADING STORE, B KWAMKH DRYCOTT OFF-LOAI BACK JOI OFF-LOAI MASONIT	PASSENGERS AT TATAZED DHEKUZULU PRIMARY SCHO WANAZI STORE, NEW CAN STORE, EMKHUNJINI AND DING PASSENGERS, TURN N P10, AGAIN LOADING AT DING PASSENGERS, TURN E, TURN RIGHT, JOIN ALEX RT HOSPITAL, TURN TO ES	THAM, TURN RIGHT D75 COTINA, PICK UF LA HIGH SCHOOL, CLINIC, TURN RIGHT JC OOL, JOIN LOMODE ROAD 1384/5, PICK UF AAN SCHOOL, PASS ROSEDALE, TURN LE TENSION, TURN RIGHT TO MAHLUBI HIG BACK TO P10, TURN RIGHT TO JOIN BHO ENNERSDALE, TURN RIGHT TO SATABAN TO P10, MOORLEIGH, JOIN BROOMCLIFF XANDRA STREET, TURN RIGHT TO HARDI TCOURT TAXI RANK, PICK UP PASSENGE	DIN P28, SKHAKHANE PASSENGERS AT FT JOIN P10, PICK UP AT H SCHOOL, LOADING AND NDWE EPHANGWENI AND IE STORE, LOADING AND ROAD, TONGAAT NG STREET TO
			LEFT TO ALEXANDRA STREET, JOIN BRO PASSENEGSR AT MOERIGH, TENSION, D	
12.8	LOSKOP '	TO LADYSMITH.		
	RIGHT JO OFFLOAD JOIN R60	NN R600, STRAIGHT TO SPE NNG PASSENGERS, LOADI	(TAXI RANK), TAKE LEFT JOIN P10, PROC RINGFIELD (WINTERTON), TURN RIGHT S NG AND RETURN, STRAIGHT TO WINTERT I RIGHT TO AMANGWE TRIBAL COURT TAX ASSENGERS.	TRAIGHT TO LADYSMITH, ON, TAKE SPRINGFIELD,
12.9	LOSKOP	TO BERGVILLE.		
	R600, STF		AXI RANK), TAKE LEFT JOIN P10, LOADING , NO LOADING PASSENGERS, STRAIGHT 1	
	RESTRIC	FION.		
			SSENGERS, TAKE SPRINGFIELD ROAD TO AMANGWE TRIBAL COURT (TAXI RANK).	WINTERTON, BACK TO
12.10	WHITE M	OUNTAIN POLICE STATION	TO ESCOURT.	
	THROUGI MORLEGI	H BHEKUZULU AREA, PASS	STATION, TAKE P28, LOADING PASSENGE STATAZELA HIGH SCHOOL, TURN RIGHT D TO ALEXANDRA STREET, TOWARDS TA	TO P10 TENSION,
12.11	TURN RIG		AXI RANK), TAKE LEFT JOIN P10, LOADING ) WINTERTON, LOADING AND OFFLOADIN 'HE SAME ROUTE.	
12.12	NKOMOK	AZINI TO ESCOURT.		
	COMPAN BROOMC PASSENC	Y, LINDOKUHLE STORE, JA LIFF ROAD TO ALEXANDRA GERS AND RETURN ALONG		ISION, MORLÈGH, JOIN DING, LOADING
12.13	JOIN BRC		NGERS, TURN RIGHT TO P10, PASS DRYC NDRA STREET TOWARDS TAXI RANK, OF THE SAME ROUTE.	
12.14	PASSENC PASSENC TENSION	GERS AND LOADING TURN GERS AT BATA SHOE COMF , MORLEGH, JOIN BROOMC	IPHINI, TURN RIGHT TO JOIN D1252, BUTH RIGHT JOIN P10, OFFLOADING PASSENGI PANY, LINDOKUHLE STORE, JAFTER STOF CLIFF ROAD TO ALEXANDRA STREET TOW RS AND RETURN ALONG THE SAME ROU <sup>-</sup>	ERS, NO LOADING RE, ROSEDALE, DRYCOTT, /ARDS TAXI RANK,

		transport		GAZETTE
R		Department: Transport		LGKZNG63-2017- MAR
	Auge Hull	Province of KwaZulu-Natal		REGION: ALL
12.15	MADOLO	BHENI TO ESTCOURT.		
	PASSENC MANDABI AND LOA BATA SHO MORLEG	I MADOLOBHENI TAKE D1252, DLC GERS THERE, PASS HADEBE STOF ENI, MADIPHINI, TURN RIGHT TO J DING TURN RIGHT JOIN P10, OFFL OE COMPANY, LINDOKUHLE STOF H, JOIN BROOMCLIFF ROAD TO AL PASSENGERS AND RETURN ALO	RE, MAGQAWE, MYANGWENI, EMA OIN D1252, BUTHELEZI GARAGE, OADING PASSENGERS, NO LOAD E, JAFTEER STORE, ROSEDALE, EXANDRA STREET TOWARDS TA	ADOLOBHENI, KWAVAL, PICK UP PASSENGERS NING P[ASSENGERS AT DRYCOTT, TENSION,
12.16	LOADING PASSENC TENSION	ANDABENI, MADIPHINI, TURN RIGH FPASSENGERS, TURN RIGHT JOIN GERS AT BATA SHOE COMPANY, L , MERLEGH, JOIN BROOMCLIFF R DING, LOADING PASSENGERS AND	P10, OFFLOADING PASSENGERS INDOKUHLE STORE, JAFTER STO DAD TO ALEXANDRA STREET TOV	5, NO LOADING RE, ROSEDALE, DRYCOTT, VARDS TAXI RANK
12.17	PASSENC LOADING DRYCOT	AKEKENI TO MADIPHINI, TURN RIG GERS AND LOADING PASSENGERS PASSENGERS AT BATA SHOE CC T, TENSION, MORLEGH, JOIN BRO FFLOADING, LOADING PASSENGE	S, TURN RIGHT JOIN P10, OFFLOA MPANY, LINDOKUHLE STORE, JA OMCLIFF ROAD TO ALEXANDRA S	DING PASSENGERS, NO FTER STORE, ROSEDALE, STREET TOWARDS TAXI
12.18	FROM NO UP PASS NO LOAD ROSEDAI	GODINI TO MAKEKENI TO MADIPHI ENGERS AND LOADING PASSENG ING PASSENGERS AT BATA SHOE LE, DRYCOTT, TENSION, MORLEG S TAXI RANK, OFFLOADING, LOAD	NI, TURN RIGHT TO JOIN D1252, B ERS, TURN RIGHT JOIN P10, OFFL COMPANY, LINDOKUHLE STORE H, JOIN BROOMCLIFF ROAD TO AI	UTHELEZI GARAGE, PICK OADING PASSENGERS, , JAFTER STORE, LEXANDRA STREET
	RIGHT JC STORE, E	BTCOURT TAXI RANK, TURN LEFT DIN P10, NO PICKING PASSENGER BATA SHOE COMPANY, TURN LEFT GERS AT KWABUTHELEZI STORE,	S AT MOERIGH, TENSION, DRYCO JOIN D1252, PICK UP PASSENGE	TT, ROSEDALE, JAPHTAR RS AND OFFLOADING
12.19	LOADING PASSENC DRYCOT	YEZANE TAKE D1252 TO MADIPHIN PASSENGERS, TURN RIGHT JOIN GERS AT BATA SHOE COMPANY, L T, TENSION, MORLEGH, JOIN BRO FLOADING, LOADING PASSENGEF	P10, OFFLOADING PASSENGERS INDOKUHLE STORE, JAFTER, STO OMCLIFF ROAD TO ALEXANDRA S	S, NO LOADING DRE, ROSEDALE, DREET TOWARDS TAXI
12.20	MQEDAN	DABA TO ESTCOURT.		
	DLANGAL COMPAN ROSEDAI TOWARD	QEDANDABA TAKE MOTEL ROAD, LALA STORE, MDUNTSHINI, MJWA Y, KWAMDAKANE, LOSKOP POLIC LE, DRYCOTT, TENSION, MORLEG S TAXI RANK, OFFLOADING, LOAE	(ELI, BHENGU STORE, SAVEMORI E STATION, LINDOKUHLE STORE, H JOIN BROOMCLIFF ROAD TO AL	E, CLINIC, BATA SHOE JAFTER STORE, EXANDRA STREET
	RIGHT P1	TCOURT TAXI RANK, TURN LEFT 10, NO PICKING PASSENGERS AT I LE, JAPHTAR STORE, TURN RIGHT	MOERIGH, TENSION, DRYCOTT, P	
12.21	+	TO ESTCOURT.		
	PASS BA ROSEDAI	TANE TAKE ROAD P10 TO ESTCO TA SHOE COMPANY, ALONG THE LE, NO LOADING PASSENGERS AT ANDRA STREET TOWARDS TAXI R	WAY, PASS LINDOKUHLE STORE, DRYCOTT, TENSION, MORLEGH,	JAFTER STORE, JOIN BROOMCLIFF ROAD
	RETURN.			
	RIGHT JC	TCOURT TAXI RANK, TURN LEFT DIN P10, NO PICKING UP PASSENG GERS AT ROSEDALE, JAPTHAR ST COURT TAXI RANK.	ERS AT MOERIGHT, TENSION, DR	YCOTT, PICK UP

	transport       Department:       Transport	GAZETTE LGKZNG63-2017- MAR
	Province of KwaZulu-Natal	REGION: ALL
12.22	FROM DLANGALALA STORE LOSKOP MDUTSHINI JOIN D214 MJWAYELI PRIM STORE. SAVE MOR STORE, CLINIC JOIN P10 LOADING, BATA SHOE CO. KW. POLICE STATION, LINDOKUHLE DRYCOTT STORE OFF – LOADING TENISIN M JOIN BROOMCLIFF ROAD, TONGAAT, MASONITE TURN RIGHT JOIN ALEXANI COME TO ESTCOURT.	AMDAKANE, LOSKOP 10ONILIEGH TURN LEFT DRA STREET TURN RIGHT
	FROM ESTCOURT TAXI RANK TURN LEFT TO PHILIP STREET AND TURN RIG TO AMANGWE TAXI RANK AND RETURN.	GHT TO LOSKOP ROAD P10
12.23	MYANGWENI TO ESTCOURT.	
	FROM AMANGWE TAXI RANK VIA D1252 MYANGWENI, SLIMANGAMEHLO, EM NYAMAMBI, MANDABENI, NGODINI OFF LOADING AT LOSKOP AT THE P10 NG ESTCOURT TAXI RANK VIA BROOMCLIFF ROAD TO ALEXANDRA STREET INT	D LOADING GO TO

		transport         Department:         Transport         Province of KwaZulu-Natal		GAZETTE LGKZNG63-2017- MAR REGION: ALL	
1)	Applicatio	n Number: APP0086076	2)	Gazette Number: LGKZNG63-2017-MAR	
3)	ID NO. 700	MT VILANE 7140337088 n: KWANGWANASE TAXI ASSOCIATION	4)	Applicant Address: PO BOX 275 KWANGWANASE	
				3973	
5)		cence Holder: VILANE MP 2095666086	6)	Existing Licence Holder Address: PO BOX 494 KWANGWANASE 3973	
7)	Type of ap	plication: DECEASED TRANSFER	8)	<b>Operating Licence Number:</b> LGKZN0603000057	
9)	Vehicle Ty	pe: MINIBUS	10)	1 X 15 (SEATED) + 0 (STANDING)	
11)	Region: UI	MKHANYAKUDE			
12.1	TO R22, PASS NGUTSHANE, PASS MSELENI, MBAZWANA, PASS LOWER MKUZE, MDUKU, PASS HLUHLUWE, STRAIGHT TO WEST ROAD, TURN LEFT TO N2, SOUTH PASS MFEKAYI, MTUBATUBA, PASS MBONAMBI, TO MANDENI AND ONLY DROP PASSENGERS, PASS STANGER TAXI RANK, EMPANGENI, MAHARINI, GINGINDLOVU, STANGER ROAD TO DURBAN, MHLANGA TO THE ROBOD NEAR CASINO, WE TAKE ARGUI STREET, WE PASS TRAIN BRIDGE, TURN LEFT R102, MNGENI ROAD, PASS DURBAN STATION TO THE YMCA TAXI AND RETURN USING THE SAME ROUTE.				
	STRAIG MBONA THE SE	GHT N2, PASS MKUZE, PASS BABAYALAA I	HOTEL, F CTION, T	URN RIGHT TO R102, WE GO STRAIGHT TO	
12.3	STRAIG		NANA, M	ROAD, PASS PHELINDABA CYCLE, PROCEED TIKINI, SKHEMELELE, TURN TO D1894, PASS FURN USING THE SAME ROUTE	
12.4					
12.5	SHAYIA	WANGWANASE TAXI RANK WE TAKE R22 NA HIGH SCHOOL, PASS ZAMALEKA TO N AND RETURN TO THE SAME ROUTE			
12.6	TO R52 DAM, P TSHEJU LESLEY TURN T	2/5 PASS SKHEMELELE TO MAKWAKWA E ROCEED STRAIGHT TO NKONKONI AND F JBA HOSPITAL, PASS ERMELO WE PROCI 7, PASS SPRINGS, PASS BENONI VIA GER	BOOM GA RIGHT TC EED TO F MISTON	S PHELINDABA CYCLE, PROCEED STRAIGHT ATE STRAIGHT TO BHAMBANANA TO JOZINI N2, NORTH PASS PHONGOLA PASS R17 BETHAL PASS TRICHARD VIA KING ROSE WE TAKE COMMERCIAL STREET STRAIGHT, REET TO THE PARK CITY TAXI RANK NO.1 AND	

			<b>transport</b> Department: Transport Province of KwaZulu-Natal		GAZETTE LGKZNG63-2017- MAR REGION: ALL
1)	Ар	plication N	umber: APP0086102	2)	Gazette Number: LGKZNG63-2017-MAR
3)	ID İ Ass	plicant: SF NO. 541014 sociation: SOCIATIO	40694080 CATO-CREST TAXI OWNERS	4)	<b>Applicant Address:</b> PO BOX40420 REDHILL 4071
5)		sting Lice NO. 52071	nce Holder: RT DLAMINI 55581081	6)	<b>Existing Licence Holder Address:</b> P.O BOX 40420 REDHILL 4310
7)	Тур	be of appli	cation: DECEASED TRANSFER	8)	Operating Licence Number: LGKZN1303000044
9)	Vel	hicle Type	MINIBUS	10)	1 X 15 (SEATED) + 0 (STANDING)
11)	Reg	gion: DUR	BAN CENTRAL		
12.1	1	CATO CRE	EST TO DURBAN.		
		ROAD INT ROAD,RIG ROAD,RIG	O MOLVER ROAD,LEFT INTO CATO MANO HT INTO JAN SMUTS HIGHWAY (M13),INT HT INTO MARKET ROAD,RIGHT INTO LEO TURNING LEFT INTO WARWICK AVENUE	or,int o bef opold	
		RIGHT INT BEREA RO AVENUE,I	O MARKET ROAD, RIGHT INTO CANONGA DAD SOUTH, LEFT INTO JAN SMUTS HIGH	TE RC WAY (I DLVER	AD TAXI RANK RIGHT INTO ALICE STREET OAD,INTO THE WESTERN FREEWAY (N3) INTO (M13) LEFT INTO BIDSTONE ROAD,INTO OWEN R ROAD,LEFT INTO CROMPTON ROAD,LEFT IK ON GRAMMAR ROAD.

			<b>transport</b> Department: Transport Province of KwaZulu-Natal			GAZETTE LGKZNG63-2017- MAR REGION: ALL
1)	Ар	plication N	Number: APP0086254	2)	Gazette Number: LG	KZNG63-2017-MAR
3)	ID As	<b>NO.</b> 68031	DURBAN LONG DISTANCE TAXI	4)	<b>Applicant Address:</b> P459 IMBIZA RD KWAMASHU 4001	
5)		isting Lice NO. 44102	nce Holder: CHRISTOPHER NGWENYA 85373087	6)	Existing Licence Hol 41 SOLLY CRESCEN 48 SUMMER SANDS NORTH BEACH 4001	
7)	Ту	pe of appli	cation: DECEASED TRANSFER	8)	Operating Licence N LGKZN1303000034	umber:
9)	Ve	hicle Type	: MINIBUS	10)	1 X 15 (SEATED) + 0	(STANDING)
,		gion: DUR	BAN CENTRAL			
12.1		FROM AP RETURN.	PROVED TAXI RANK IN DURBAN TO APPR	OVED	TAXI RANK IN BABAN	ANGO DIRECT AND
		PROCEEL	RTWRIGHT FLATS TAXI RANK INTO UMGE D TO N2 AT BALLITO, INTO AND ALONG TH 68 TO TAXI RANK AT BABANANGO AND RE	EN2	TO R66, INTO AND ALC	
		RETURN <sup>-</sup>	TRIP			
		BALLITO; RIGHT IN	BANANGO TAXI RANK INTO AND ALONG R PROCEED ALONG M4 TO DURBAN, RIGHT TO LEOPOLD STREET, RIGHT INTO WARW STREET, TO CARTWRIGHT FLATS TAXI RAI	INTO	ARGYLE ROAD, LEFT	INTO UMGENI ROAD,
12.2		FROM AP RETURN.	PROVED TAXI RANKS IN DURBAN TO APP	ROVE	D TAXI RANKS IN MAN	IGUZA DIRECT AND
		PROCEED PASSING	RTWRIGHT FLATS TAXI RANK INTO UMGE O TO N2 AT BALLITO, INTO AND ALONG N2 JOZINI INTO AND ALONG R22 TO KWANG\ YANSE TAXI RANK AND RETURN.	, INTO	AND ALONG R38, INT	O AND ALONG R38 BY
		RETURN.				
	FROM KWANGWANASE TAXI RANK INTO MAIN ROAD, INTO AND ALONG R22, INTO AND ALONG R38 PASSING JOZINI, INTO AND ALONG N2, JOIN M4 AT BALLITO, PROCEED ALONG M4 TO DURBAN, RI INTO ARGYLE STREET, LEFT INTO UMGENI ROAD, RIGHT INTO LEOPOLD STREET, RIGHT INTO WARWICK AVENUE, RIGHT INTO ALICE STREET, LEFT INTO ALBERT STREET, TO CARTWRIGHT FL TAXI RANK.				G M4 TO DURBAN, RIGHT EET, RIGHT INTO	
12.3		FROM AP	PROVED TAXI RANK IN DURBAN TO APPR	OVED	TAXI RANK IN ESHOV	VE DIRECT AND RETURN.
		STAMFOF N2 TO R6	ABBE STREET TAXI RANK, LEFT INTO OSE RDHILL ROAD INTO ARGYLE ROAD JOIN M 6, INTO AND ALONG R66, TO ESHOWE, INT E ROAD TO ESHOWE TAXI RANK AND RET	4 PRO O AN	CEED TO N2 AT BALL	ITO, CONTINUE ALONG
		RETURN				
		ALONG R	HOWE TAXI RANK INTO OSBORNE ROAD, 66, INTO AND ALONG N2, JOIN M4 AT BALL ROAD, LEFT INTO UMGENI ROAD, RIGHT IN RIGHT INTO ALICE STREET, LEFT INTO AL K.	ITO, F NTO L	PROCEED ALONG M4 EOPOLD STREET, RIG	TO DURBAN, RIGHT INTO GHT INTO WARWICK

		<b>transport</b> Department: Transport Province of KwaZulu-Natal		GAZETTE LGKZNG63-2017- MAR REGION: ALL
12.4	FROM AP	PROVED TAXI RANK IN DURBAN	I TO APPROVED TAXI RANK IN MK	UZE DIRECT AND RETURN.
	PROCEEL		ITO UMGENI ROAD TURN INTO AR ALONG N2 RIGHT INTO MKUZE MA URN.	
	RETURN			
	BALLITO, RIGHT IN	PROCEED ALONG M4 TO DURB	YENUE, INTO MAIN ROAD, INTO AN AN, RIGHT INTO ARGYLE ROAD, LI TO WARWICK AVENUE, RIGHT INT & TAXI RANK.	EFT INTO UMGENI ROAD,
12.5	APPROV	ED TAXI RANKS IN DURBAN TO	APPROVED TAXI RANKS IN PONG	OLA DIRECT AND RETURN.
		BALLITO, INTO AND ALONG N2	NTO UMGENI ROAD, INTO ARGYLE TO PONGOLA, TURNING INTO PON	
	RETURN			
	DURBAN, INTO WA	, RIGHT INTO ARGYLE ROAD, LE	LONG N2, JOIN M4 AT BALLITO, PI FT INTO UMGENI ROAD, RIGHT IN ICE STREET LEFT INTO ALBERT S	TO LEOPOLD STREET, RIGHT
12.6	STAMFOF	RDHILL ROAD INTO ARGYLE ROA	INTO OSBORNE STREET, INTO FI AD JOIN M4 PROCEED TO N2 AT B NG R618 TO TAXI RANK AT HLABIS	ALLITO, INTO AND ALONG N2
	PROCEEL	D ALONG M4 TO DURBAN, RIGHT	ONG R618, INTO AND ALONG N2, J F INTO ARGYLE ROAD, LEFT INTO K AVENUE, RIGHT INTO ALICE STF EET TAXI RANK.	UMGENI ROAD, RIGHT INTO
12.7	ROAD INT	TO ARGYLE ROAD AND JOIN M4 D ALONG R66 BY PASSING ESHC	OSBORNE STREET, INTO FIRST A PROCEED TO N2 AT BALLITO, INT WE, INTO AND ALONG R34, RIGHT ET TO ULUNDI TAXI RANK AND RE	O AND ALONG N2 TO R66, I INTO AND ALONG R66 TO
	R34, INTO PROCEEL	D AND ALONG R66 BY PASSING E D ALONG M4 TO DURBAN, RIGHT	S MGOGO STREET, INTO AND ALC ESHOWE, INTO AND ALONG N2, JC T INTO ARGYLE ROAD, LEFT INTO K AVENUE, RIGHT INTO ALICE STF E STREET TAXI RANK.	DIN M4 AT BALLITO, UMGENI ROAD, RIGHT INTO
12.8	PROCEEL	D TO N2 AT BALLITO, PROCEED	NTO UMGENI ROAD TURN INTO A ALONG N2 INTO AND ALONG R74 INSKOP TO KRANSKOP TAXI RANI	BY PASSING STANGER TO
	AND ALO	NG N2, JOIN M4 AT BALLITO, PR O UMGENI ROAD, RIGHT INTO LI REET, LEFT INTO ALBERT STRE	ROAD, INTO AND ALONG R74 BY OCEED ALONG M4 TO DURBAN, R EOPOLD STREET, RIGHT INTO WA ET TO CARTWRIGHT FLATS TAXI I	IGHT INTO ARGYLE ROAD, RWICK AVENUE, RIGHT INTO RANK.
12.9	ROAD, UN	MGENI ROAD INTO LEOPOLD ST D, ALONG R103, JOIN N11 PROC	OOSBORNE STREET, INTO FIRST A REET JOIN N3 AND PROCEED ALC EED TO R692 TO DUNDEE INTO A T TAXI RANK IN DUNDEE AND RET	ONG N3 TO R103 AT ND ALONG R68, INTO
	N11, INTC	D AND ALONG R103, JOIN N3 AT	O AND ALONG R68, INTO AND ALO COLENSO, INTO AND ALONG N3 T T STREET, UMGENI ROAD TO CRA	O DURBAN, OLD DUTCH

	transport         Department:         Transport         Province of KwaZulu-Natal	GAZETTE LGKZNG63-2017- MAR REGION: ALL
12.10	ROAD INTO ARGYLE ROAD JOIN M4 PROCEED	RNE STREET, INTO FIRST AVENUE / STAMFORDHILL O N2 AT BALLITO, INTO AND ALONG N2 TO R34, INTO AND ALONG BULLION ROAD, INTO KRUGER RAND ROAD
	ALONG R34 (JOHN ROSS HIGHWAY), INTO AND TO DURBAN, RIGHT INTO ARGYLE ROAD, LEFT	R RAND ROAD, INTO AND ALONG BULLION ROAD, ALONG N2, JOIN M4 AT BALLITO, PROCEED ALONG M4 NTO UMGENI ROAD, RIGHT INTO LEOPOLD STREET, ICE STREET, LEFT INTO ALBERT STREET, INTO UMGENI
12.11		RNE STREET, INTO FIRST AVENUE / STAMFORDHILL O N2 AT BALLITO, INTO AND ALONG N2 TO R22 AT ILULUWE TAXI RANK AND RETURN.
	BALLITO; PROCEED ALONG M4 TO DURBAN, RI	INTO AND ALONG R22, INTO AND ALONG N2, JOIN M4 AT GHT INTO ARGYLE ROAD, LEFT INTO UMGENI ROAD, RWICK AVENUE, RIGHT INTO ALICE STREET, LEFT INTO BE STREET TAXI RANK
12.12	ROAD AND TURN INTO LEOPOLD STREET, INTO	RNE STREET, INTO FIRST AVENUE INTO EPSOME AND ALONG N3 AND PROCEED TO R103 AT COLENSO O NEWCASTLE, TURN INTO ALLEN STREET, INTO NEWCASTLE TAXI RANK AND RETURN.
		KKER STREET, INTO KIRKLAND STREET, INTO ALLEN IG R103, JOIN N3 AT COLENSO, INTO AND ALONG N3 TO ET
12.13	ROAD, UMGENI ROAD INTO LEOPOLD STREET,	RNE STREET INTO FIRST AVENUE, JOIN EPSOME JOIN N3 AND PROCEED ALONG N3, FROM N3 ONTO ND TURN AT QUEEN STREET TO LADYSMITH TAXI
		EET, INTO N11, INTO AND ALONG R103, JOIN N3 AT TO OLD DUTCH ROAD, ALICE STREET, LEFT INTO 'REET TAXI RANK.

		<b>transport</b> Department: Transport Province of KwaZulu-Natal		GAZETTE LGKZNG63-2017- MAR REGION: ALL
12.14	FROM AF	PROVED TAXI RANK IN DURBAN T	O APPROVED TAXI RANKS IN EMP	PANGENI DIRECT AND
	ROAD IN AND ALO	RABBE STREET TAXI RANK, INTO C TO ARGYLE ROAD JOIN M4 PROCE NG R66 BY PASSING GINGINDLOV OHN ROSS HIGHWAY TO EMPANG	ED TO N2 AT BALLITO, INTO AND A U, INTO ALONG R102 TO EMPANGE	ALONG N2 TO R66, INTO
	RETURN			
	AND ALO ALONG M STREET,	IPANGENI "A" TAXI RANK INTO ANI NG R66 BY PASSING GINGINDLOV 14 TO DURBAN, RIGHT INTO ARGYI RIGHT INTO WARWICK AVENUE, F GENI ROAD TO CRABBE STREET T	U, INTO AND ALONG N2, JOIN MÁ A LE ROAD, LEFT INTO UMGENI ROA RIGHT INTO ALICE STREET, LEFT IN	AT BALLITO, PROCEED
	ROAD IN AND ALO	RABBE STREET TAXI RANK, INTO C TO ARGYLE ROAD JOIN M4 PROCE NG R66 BY PASSING GINGINDLOV GENI RAIL), TO "B" RANK EMPANGE	ED TO N2 AT BALLITO, INTO AND A U INTO AND ALONG R102, INTO AN	ALONG N2 TO R66, INTO
	RETURN			
	ALONG R DURBAN, WARWIC	" RANK EMPANGENI RAIL INTO ANI 866 BY PASSING GINGINDLOVU, IN , RIGHT INTO ARGYLE ROAD, INTO K AVENUE, RIGHT INTO ALICE STF STREET TAXI RANK.	TO N2, JOIN M4 AT BALLITO, PROC UMGENI ROAD, RIGHT INTO LEOF	EED ALONG M4 TO POLD STREET, RIGHT INTO
12.15	FROM AF RETURN.	PROVED TAXI RANKS IN DURBAN	TO APPROVED TAXI RANK IN MEL	MOTH DIRECT AND
	INTO ARC	RABBE STREET TAXI RANK, LEFT II GYLE ROAD JOIN M4 PROCEED TO 166 TO MELMOTH, INTO AND VICTO	N2 AT BALLITO, INTO AND ALONG	S N2 TO R66, INTO AND
	RETURN			
	M4 AT BA ROAD, RI	ELMOTH TAXI RANK INTO VICTORI, LLITO; PROCEED ALONG M4 TO D IGHT INTO LEOPOLD STREET, RIG O ALBERT STREET, INTO UMGENI	URBAN, RIGHT INTO ARGYLE ROA HT IN TO WARWICK AVENUE, RIGH	D, LEFT INTO UMGENI IT INTO ALICE STREET,
12.16	FROM AF	PROVED TAXI RANK IN DURBAN T D TRIP.	O APPROVED TAXI RANK IN MAND	DINI DIRECT AND RETURN
	JOIN M4 I DARNALL	FROM CARTWRIGHT FLATS TAXI R PROCEED TO N2 AT BALLITO, INTO - TO R102, INTO AND ALONG R102 TO AMATIKULU RANKING AT THE	) AND ALONG N2 UNTIL R245, INTO TO R258 INTO MANDINI, INTO AND	) AND ALONG R245 VIA ALONG MAIN ROAD
	RETURN	TRIP.		
	AND ALO ALONG M STREET,	FROM MANDINI TAXI RANK INTO AI NG R102 VIA DARNALL INTO AND / 14 TO DURBAN, RIGHT INTO ARGYI RIGHT INTO WARWICK AVENUE, F IGHT FLATS TAXI RANK.	ALONG R245, INTO N2, JOIN M4 AT LE ROAD, LEFT INTO UMGENI ROA	BALLITO, PROCEED

		transport		GAZETTE
		Department: Transport		LGKZNG63-2017- MAR
- LEONER		Province of KwaZulu-Natal		REGION: ALL
12.17	FROM AP RETURN FORWARI		RBAN TO APPROVED TAXI RANK IN MTU	BATUBA DIRECT AND
	STAMFOF TO BHOE ROAD, IN	RDHILL ROAD INTO ARGYLE BOZA ROAD (MTUBATUBA) I	I RANK, LEFT INTO OSBORNE STREET I ROAD JOIN M4 PROCEED TO N2 AT BA NTO AND ALONG BHOBOZA ROAD, INTO ROAD, INTO AND ALONG NYATHI ROAI	LLITO, INTO AND ALONG N2 AND ALONG RIVERVIEW
	RETURN -	TRIP.		
	ROAD, IN JOIN M4 A UMGENI F	TO AND ALONG RIVERVIEW AT BALLITO, PROCEED ALO ROAD, RIGHT INTO LEOPOL	NK, INTO AND ALONG NYATHI ROAD, IN 7 ROAD, INTO AND ALONG BHOBOZA RO NG M4 TO DURBAN, RIGHT INTO ARGYL D STREET, RIGHT INTO WARWICK AVEN 7, UMGENI ROAD TO CRABBE STREET T	AD, INTO AND ALONG N2, E ROAD, LEFT INTO IUE, RIGHT INTO ALICE
12.18	FROM AP	PROVED TAXI RANK IN DUF	RBAN TO APPROVED TAXI RANK IN STAN	IGER DIRECT AND RE
	FORWARI	D TRIP.		
	JOIN M4,	INTO AND ALONG M4, INTO	TAXI RANK INTO UMGENI ROAD TURN II R214 VIA UMHLALI, JOIN R102 VIA SHAK O BALCOMBE ROAD TO KWA DUKUZA/S	ASKRAAL TURN INTO
	RETURN -	TRIP.		
	LUTHULI : DURBAN,	STREET, JOIN THE R102 VIA INTO ARGYLE ROAD, LEFT ( AVENUE, RIGHT INTO ALIO	GER TAXI RANK INTO BALCOMBE ROAD, A SHAKASKRAAL, INTO R214 VIA UMHLA INTO UMGENI ROAD, RIGHT INTO LEOP CE STREET LEFT INTO ALBERT STREET,	LI , INTO AND ALONG M4 TO OLD STREET, RIGHT INTO
12.19	FROM AP	PROVED TAXI RANK IN DUF	RBAN TO APPROVED TAXI RANK IN NON	GOMA .
	FORWARI	D TRIP.		
	STAMFOF	RDHILL ROAD INTO ARGYLE 2 TO R66, INTO AND ALONG	I RANK LEFT INTO OSBORNE STREET, I ROAD AND JOIN M4 PROCEED TO N2 A R66 BY PASSING ESHOWE, INTO AND A TO NONGOMA TAXI RANK AND RETURN	T BALLITO, INTO AND ALONG R34, TURN TO R66
	RETURN -	TRIP.		
	INTO AND ALONG M STREET,	) ALONG R66 BY PASSING E 4 TO DURBAN, RIGHT INTO	K, TURN INTO R66 BY PASSING ULUNDI, SHOWE, INTO AND ALONG N2, JOIN M4 ARGYLE ROAD, LEFT INTO UMGENI RO NUE, RIGHT INTO ALICE STREET, LEFT TAXI RANK.	AT BALLITO, PROCEED AD, RIGHT INTO LEOPOLD

	<u>e</u> r			
		transport		GAZETTE
1		Transport		LGKZNG63-2017- MAR
	SUUL SUUL	Province of KwaZulu-Natal		REGION: ALL
12.20	FROM AP FORWAR		I TO APPROVED TAXI RANK IN VRYH	EID DIRECT AND RETURN
	STAMFOR GINGINDI	RDHILL ROAD JOIN M4 PROCEEI _OVU INTO AND ALONG R34 VIA	NK LEFT INTO OSBORNE STREET, IN O TO N2 AT BALLITO INTO AND ALON MELMOTH AND CONTINUE TO VRYH T STREET TO VRYHEID TAXI RANK A	IG N2, TO R66 VIA IEID EAST ON R34 JOIN
	RETURN	TRIP.		
	INTO AND JOIN M4 / UMGENI I	) ALONG R34 VIA MELMOTH, INT AT BALLITO, PROCEED ALONG N ROAD, RIGHT INTO LEOPOLD ST	BOCRET STREET, INTO STRETCH S O AND ALONG R66 VIA GINGINDLOV 14 TO DURBAN, RIGHT INTO ARGYLE REET, RIGHT INTO WARWICK AVENI IGENI ROAD TO CRABBE STREET TA	U, INTO AND ALONG N2, EROAD, LEFT INTO JE, RIGHT INTO ALICE
	THE RET	REAS DO NOT ALLOW THIS WHE	P IN REVERSE SAVE AND EXCEPT W EREUPON THE ROUTE SHALL BE AS RESCRIBED BY THE RELEVANT LOCA	CLOSE AS POSSIBLE TO
12.21	SCHEDU	_E "B"		
	ROUTE 1	3.		
	FROM AP RETURN FORWAR		I TO APPROVED TAXI RANK IN FICKS	BURG DIRECT AND
	ALONG LI ALONG R	EOPOLD STREET INTO AND ALC 711 VIA FOURIESBERG, INTO AN	RANK INTO AND ALONG UMGENI RO NG N3 TO HARRISMITH INTO AND AI ND ALONG R26 TO FICKSBURG, INTO NK IN FICKSBURG AND RETURN.	LONG R712, INTO AND
	RETURN	TRIP.		
	AND ALO AND ALO	NG R26, INTO AND ALONG R711	TO AND ALONG TOORN STREET, INT VIA FICKSBURG, INTO AND ALONG F UTCH ROAD, ALICE STREET, LEFT IN	R712 TO HARRISMITH INTO
	FROM FIG MAIN ROA N3 TO DU FLATS TA	CKSBURG TAXI RANKTO N3 IN AD RIGHT INTO CROMPTON STF IRBAN, INTO OLD DUTCH ROAD,	URN TRIPS TO DURBAN (DROP PAS TO AND ALONG M13 TO PINETOWN I REET TO M13, JOIN N3 AT PARADISE ALICE STREET LEFT INTO ALBERT S INETOWN.	NTO AND ALONG OLD VALLEY INTO AND ALONG
12.22		PROVED TAXI RANK IN DURBAN IK NO. 2 DIRECT AND RETURN.	I TO WANDERERS STREET, JOHANN	ESBURG TO PARK CITY
	ROUTE: F UMGENI I HARRISM TROY ST	ROM CRABBE STREET / OSBOR ROAD, LEOPOLD STREET, INTO IITH TO M2 WEST JOHANNESBU	RNE STREET TAXI RANK INTO FIRST / AND ALONG N3 BY PASSING PIETER RG, INTO AND ALONG HARROW ROA ERS STREET, TO WANDERERS STRE	MARTIZBURG, AD, ANDERSON STREET,
	RETURN	TRIP.		
	STREET, HARRISM	INTO AND ALONG HARROW RO/ IITH, AND PIETERMARITZBURG	KI RANK INTO PLAIN STREET, TROY S AD, INTO AND ALONG M2 EAST, INTO FO DURBAN, INTO OLD DUTCH ROAE TO CRABBE STREET / OSBORNE STF	) AND ALONG N3 PASSING ), ALICE STREET, LEFT

	<b>transport</b> Department:         Transport         Province of KwaZulu-Natal	GAZETTE LGKZNG63-2017- MAR REGION: ALL
12.23	FROM APPROVED TAXI RANK IN DURBAN TO APPROVED TAXI RANK IN QWA FORWARD TRIP.	AQWA DIRECT AND RETURN
	ROUTE: FROM CARTWRIGHT FLATS TAXI RANK INTO AND ALONG UMGENI F LEOPOLD STREET, INTO AND ALONG N3 TO HARRISMITH FROM HARRISMIT ALONG R57 TO PHUTHADITJABA INTO AND ALONG MAMPOI STREET TO QW RETURN. ALTERNATIVELYINTO AND ALONG N3 TO R74, INTO AND ALONG R74, TO F R712, INTO AND ALONG R57 TO PHUTHADITJABA, MAMPOI STREET TO QWA RETURN.	H ALÓNG R712, INTO AND AQWA TAXI RANK AND R712, INTO AND ALONG
	RETURN TRIP.	
	ROUTE: FROM QWAQWA TAXI RANK INTO AND ALONG MAMPOI STREET, IN AND ALONG R712 TO HARRISMITH, INTO AND ALONG N3 TO DURBAN, INTO STREET, LEFT INTO ALBERT STREET, INTO CARTWRIGHT FLATS TAXI RANK	OLD DUTCH ROAD, ALICE
	ALTERNATIVELY: VIA PINETOWN ON RETURN TRIPS TO DURBAN (DROP PAS	SSENGERS ONLY).
	FROM: QWAQWA TAXI RANKTO N3 INTO AND ALONG M13 TO PINETOWN I ROAD RIGHT INTO CROMPTON STREET TO M13, JOIN N3 AT PARADISE VALI TO DURBAN INTO OLD DUTCH ROAD, ALICE STREET LEFT INTO ALBERT STI FLATS TAXI RANK.	LEY INTO AND ALONG N3
12.24	NO PASSENGERS TO BE PICKED UP IN PINETOWN. DURBAN METRO TO WELKOM.	
12.24	ROUTE: FROM CARTWRIGHT FLATS TAXI RANK INTO AND ALONG UMGENI F ALONG LEOPOLD STREET INTO AND ALONG N3 TO HARRISMITH, INTO AND BETHLEHEM, SENEKAL, INTO AND ALONG R70 VIA VENTERSBERG, INTO AN INTO AND ALONG POWER ROAD TO CONSTANTIA / MOTHUSI ROAD TO TAXI RETURN.	ALONG N5 VIA D ALONG R73 VIA VIRGINIA
	RETURN TRIP.	
	ROUTE: FROM WELKOM TAXI RANK INTO CONSTANTIA / MOTHUSI ROAD, IN ROAD, INTO AND ALONG R73 VIA VIRGINIA, INTO AND ALONG R70 VIA VENT ALONG N5 VIA SENEKAL AND BETHLEHEM, INTO HARRISMITH, INTO AND AL OLD DUTCH ROAD, ALICE STREET, LEFT INTO ALBERT STREET, INTO CART	ERSBERG, INTO AND ONG N3 TO DURBAN, INTO
	ALTERNATIVELY: VIA PINETOWN ON RETURN TRIPS TO DURBAN (DROP PAS	SSENGERS ONLY).
	FROM WELKOMTO N3 INTO AND ALONG M13 TO PINETOWN INTO AND ALC INTO CROMPTON STREET TO M13, JOIN N3 AT PARADISE VALLEY INTO AND INTO OLD DUTCH ROAD, ALICE STREET TO CARTWRIGHT FLATS TAXI RANK	ALONG N3 TO DURBAN
	NO PASSENGERS TO BE PICKED UP IN PINETOWN. NB: RETURN JOURNEY THE RETURN TRIP IS THE FORWARD TRIP IN REVERSE SAVE AND EXCEPT IN CITY AREAS DO NOT ALLOW THIS WHER EUPON THE ROUTE SHALL BE A THAT OF THE FORWARD TRIP AND AS PRESCRIBED BY THE RELEVANT LOO	S CLOSE AS POSSIBLE TO



## transport

Department: Transport **Province of KwaZulu-Natal** 



LGKZNG63-2017-MAR REGION: ALL

12.25 DURBAN CBD TO GINGINDLOVU.

FROM APPROVED TAXI RANK IN DURBAN TO APPROVED TAXI RANK IN GINGINDLOVU DIRECT AND RETURN.

ROUTE: FROM CRABBE STREET TAXI RANK, INTO OSBORNE STREET, INTO FIRST AVENUE/STAMFORDHILL ROAD INTO ARGYLE ROAD JOIN M4 PROCEED TO N2 AT BALLITO, PROCEED ALONG THE N2 TO R258, INTO AND ALONG R258, INTO AND ALONG ROAD R102 TO MAIN STREET, GINGINDLOVU, CONTINUE ALONG MAIN STREET TO GINGINDLOVU TAXI RANK AND RETURN.

RETURN TRIP.

ROUTE: FROM GINGINDLOVU TAXI RANK INTO MAIN STREET, INTO AND ALONG R258, INTO N2, JOIN M4 AT BALLITO; PROCEED ALONG M4 TO DURBAN, RIGHT INTO ARGYLE ROAD, LEFT INTO UMGENI ROAD, RIGHT INTO LEOPOLD STREET, RIGHT INTO WARWICK AVENUE, RIGHT INTO ALICE STREET, LEFT INTO ALBERT STREET, INTO UMGENI ROAD TO CRABBE STREET TAXI RANK.

			transport			GAZETTE
2			Transport			LGKZNG63-2017- MAR
		SUGHE	Province of KwaZulu-Natal			REGION: ALL
1)	App	lication I	Number: APP0086277	2)	Gazette Number: LG	KZNG63-2017-MAR
3)	ID N Ass	<b>IO.</b> 62041	I NXUMALO 30638085 MONDLO & DISTRICT TAXI OWNERS N	4)	Applicant Address: P.O BOX 874 MONDLO 3105	
5)			nce Holder: S NXUMALO 96942080	6)	Existing Licence Hol P O BOX 874 EMONDLO VRYHEID KWA-ZULU NATAL 3105	der Address:
7)			cation: DECEASED TRANSFER	8)	Operating Licence N LGKZN0803000194	umber:
9)			: MINIBUS	10)	1 X 15 (SEATED) + 0	(STANDING)
· ·		jion: ZUL				
12.1	-	TO ULUN	ONDLO TAXI RANK, RIGHT TO 3RD AVENUE DI TAXI RANK, OFF LOAD PASSENGERS, B D TO MELMOTH, NDUNDULU, NKWALINI, T( K, BACK ON THE SAME ROUTE TO MONDL	ÁCK T O UNI\	O R68, RIGHT TO R34 /ERSITY OF ZULULAN	, PASS MTHONJANENI,
12.2	ļ	JOINING I LEFT TO	NDLO TAXI RANK, LEFT TO 3RD AVENUE P411 ROAD, PASS POLICE STATION TO GR R33 TO KINGSLEY, TAYSIDE, PROCEED WI E ROUTE WITH PASSENGERS.	RACE,	RIGHT TURN TO P54	TO BLOOD RIVER, TURN
12.3	2.3 MONDLO TO DURBAN. STARTING POINT: MONDLO TAXI RANK, RIGHT TO 3RD AVENUE, PICKING UP FROM ALL WARDS, JOINING P463, TURN RIGHT TO R34, PASS GLUCKSTADT TO MELMOTH, JOINING R68 TO NDUNDULU TO NKWALINI TO ESHOWE, TO GINGINDLOVU, RIGHT TO DOKODWENI TO N2, MANDINI TO ULTRA CITY STOP FOR REFRESHMENTS, START BACK TO N2, PASS STANGER, LEFT TO BALLITO, RIGHT TO M4, PASS UMHLANGA ROCKS, RIGHT TO ARGYLE, LEFT TO UMNGENI ROAD, OFFLOAD PASSENGERS AT DURBAN STATION, PROCEED AND TURN RIGHT TO BEREA ROAD TO N3, RIGHT OLD MAIN ROAD TO HILL STREET PINETOWN TAXI RANK, AND BACK TO EMONDLO TAXI RANK, THE SAME ROUTE.					IG R68 TO NDUNDULU TO NDINI TO ULTRA CITY ALLITO, RIGHT TO M4, OAD PASSENGERS AT T OLD MAIN ROAD TO
12.4		STARTING PASSENG MPOFINI PASSENG STREET, TO CHUR ROUTE E STREET, HOSPITAI LANDROS	TO VRYHEID POINT: MONDLO TAXI RANK, TURN RIGH ERS ON ALL WARDS, TURN LEFT TO R34, SECONDARY SCHOOL, PASS VRYHEID ST, SERS TO MASONS STREET, EAST STREET DEPUTASIE STREET, WEST STREET, EMN CH STREET AND CROSS UTRECHT STREE NTERING VRYHEID, FROM R34, PASS LAKI UITLANDER, HEREN, AFRIKANER, BOREN, _ AND PRISON, BACK TO EAST STREET, TIC S STREET, LEFT TO UTRECHT STREET, RIC HE SAME ROUTE.	TURN ATION , HIGH ET ST ET, TUI E SIDE MARH JRN R	I RIGHT TO CRESCEN , PROCEED TO CHUR STREET, PRESIDEN REET, PARK STREET, RN RIGHT TO SHOPR , PROCEEDED TO EA (ET STREET, UTRECH IGHT TO HLOBANE S	IT STREET, PASS CCH STREET, DELIVERING I STREET, LANDROS EDWARD STREET, BACK ITE TAXI RANK, SECOND ST CROSS SOUTH IT TO VRYHEID TREET, SMALL STREET,
12.5		MONDLO MONDLO PROCEEI R37, PAS	TO NEWCASTLE TAXI RANK, LEFT TO 3RD AVENUE, RIGHT D TO P411, RIGHT TO P54, PASS BLOOD RI S NINE MILE, LEFT TO N11, TURN TO ALLE NEWCASTLE TAXI RANK AND RETURN W	VER S N STR	TORE, CROSS R33 TO EET AT THE LAST RC	O R34, TURN LEFT TO BOT, TURN LEFT AND

	transport         Department:         Transport         Province of KwaZulu-Natal	GAZETTE LGKZNG63-2017- MAR REGION: ALL
12.6	MONDLO TO NCOME PRISON	
	FROM MONDLO TAXI RANK, PICK UP PASSENGERS, TURN RIGHT TO 3RD AV GOBINSIMBI STREET, PASS MONDLO POLICE STATION TO P258, RIGHT P54, LOAD AND LOAD PASSENGERS, BACK TO P54 TO BLOOD RIVER STORE, OFI PASSENGERS, RIGHT TO R34, JOIN CHURCH STREET, LEFT TO LANDROS S' SHOPRITE TAXI RANK, OFF LOAD PASSENGERS AND LOAD PASSENGERS, F RANK, THE SAME ROUTE.	RIGHT TO D1311, OFF F LOAD AND LOAD TREET, RIGHT TO
12.7	MONDLO TO MHLONGO FARM	
	FROM MONDLO TAXI RANK, PICK UP PASSENGERS, TURN RIGHT TO 3RD AV GOBINSIMBI STREET, JOIN P258, LEFT D1360, LEFT TO D238, CONTINUE TO RANK, OFF LOAD AND LOAD PASSENGERS, RETURN TO MONDLO THE SAME	MHLONGO FARM TAXI
12.8	MONDLO TO MVUNYANE	
	FROM MONDLO TAXI RANK, LOAD PASSENGERS, RIGHT TO 3RD AVENUE, TO STREET, JOIN P258, LEFT TO P199, LEFT TO D1303, TURN RIGHT TO D1309, I OFF LOAD AND LOAD PASSENGERS, RETURN TO MONDLO TAXI RANK VIA T	_EFT A3470 TO MVUNYANE,
12.9	6. MONDLO TO NQUTU.	
	STARTING POINT: MONDLO TAXI RANK, LEFT TO 3RD AVENUE TO GOBINSIN PASS KWAMANYATHI BOTTLE STORE, PASS NTABABOMVU, TURN LEFT TO TURN LEFT TO TAXI RANK, RETURN BACK WITH PASSENGERS THE SAME R	P54, PROCEED TO NQUTU,

			<b>transport</b> Department: Transport Province of KwaZulu-Natal		GAZETTE LGKZNG63-2017- MAR REGION: ALL
1)	Ар	plication N	lumber: APP0084960	2)	Gazette Number: LGKZNG63-2017-MAR
3)	ΙD	plicant: BAND: 59051		4)	Applicant Address: P.O. BOX 646 NEWHANOVER KWAZULU-NATAL
					3230
5)			nce Holder: NOT APPLICABLE APPLICABLE	6)	Existing Licence Holder Address: NOT APPLICABLE
7)	Ту	pe of appli	cation: NEW OPERATING LICENCE	8)	Operating Licence Number: LKNKZN0126484
9)	Ve	hicle Type	: MINIBUS	10)	1 X 15 (SEATED) + 0 (STANDING)
11)	Re	gion: UMG	GUNGUNDLOVU		
12.2	<ul> <li>DALTON TAXI ASSOCIATION</li> <li>DALTON – PIETERMARITZBURG ROUTE 1</li> <li>INBOUND (FORWARD) FROM : Dalton – Rank No. 1 (KPX0051) Via: P503, P36, MR52, P424, MR6, Greytown, Church, Old Market, Longmarket TO (Destination): Longmarket Street- Adjacent Capital Centre Car Park Rank No. 4 (KPC0083)</li> <li>OUTBOUND (FORWARD) FROM : Longmarket Street- Adjacent Capital Centre Car Park No.4 (KPC0083)</li> <li>Via: Longmarket, East, Church, Greytown, MR6, P424, MR25, P36, P503 TOP (Destination): Dalton Rank No.4 (KPX0051)</li> </ul>				
12.2		ROUTE 2 INBOUND FROM : ( Via: P34 TO (Destir OUTBOUN FROM : ( Via: (N3,	- GREYTOWN JOHANNESBURG (FORWARD) Greytown and Johannesburg 2, P159, MR6, (Greytown- P12, P294, N3) Nation): Greytown and Johannesburg ND (RETURN) Greytown and Johannesburg P294, P12 – Greytown) MR6, P159, P342 Nation): Dalton (KPX0051)		

	ī <b>1000</b>	<b>transport</b> Department: Transport Province of KwaZulu-Natal	GAZETTE LGKZNG63-2017- MAR REGION: ALL
12.3	DALTON – ROUTE 3	DURBAN	
	FROM : Da Via: P503	FORWARD) alton Rank No. 1 (KPX0051) , P63, P424, MR6, Greytown, Ohrtmann, N3 ation): Durban	
	FROM : Du Via: N3, C	D (RETURN) urban Dhrtmann, Greytown, MR6, P424, MR25, P63, P503 ution): Dalton Rank No. 1 (KPX0051)	
12.4	DALTON – ROUTE 4	TONGAAT	
	FROM : Da Via: P581,	FORWARD) alton Rank No.1 (KPX0051) P156, MR25 (P2-2) ation): Tongaat	
	FROM : To Via: (P2-2	D (RETURN) ongaat ), MR25, P181 ation): Dalton Rank No. 1 (KPX0051)	
12.5	WARTBURG	G – DALTON	
	FROM : W Via: MR25	FORWARD) 'artburg Rank No. 1- MR25 (KPX0054) 5, P63, P503 ıtion): Dalton Rank No. 1 (KPX0051)	
	FROM : Da Via: P503	D (FORWARD) alton Rank No. 1 (KPX0054) , P63, MR25 ation): Wartburg Rank No.1 (KPX0054)	
12.6	NEW HANC ROUTE 7	VER- PIETERMARITZBURG	
	FROM : Ne Via: MR6,	FORWARD) ew Hanover Rank – MR6 (KPX0050) Greytown, Church, Old Market, Longmarket ation): Longmarket Street Rank No. 4 – Adjacent Capital Centre Car Park	(KPC0083)
	FROM : Lo Car Park (K Via: Longr	market, East, Church, Greytown, MR6	
	TO (Destina	ition): New Hanover Rank – MR6 (KPX0050)	

		<b>transport</b> Department: Transport Province of KwaZulu-Natal		GAZETTE LGKZNG63-2017- MAR REGION: ALL
12.7	ROUTE 8 INBOUND FROM : 1 TO (Destin OUTBOUI FROM : 0	OVER- GREYTOWN (FORWARD) New Hanover Rank – Mr6 (KPX0060 hation): Greytown ND (RETURN) Greytown via MR6 hation): New Hanover Rank- MR6 (i		
12.8	ROUTE 9 INBOUND FROM : I Via: MR TO (Destin OUTBOUI FROM : I Via: P15	nation): Dalton Rank No.1 (KPX005 ND (RETURN) Dalton Rank No. 1 (KPX0050)	0)	
12.9	ROUTE 1 INBOUND FROM : 1 Via: P27 TO (Destin OUTBOUI FROM : 1 Via: P15	ANTU – DALTON ) (FORWARD) Njengabantu 8, P158, P156 nation): Dalton Rank No. 1 (KPX005 ND (FORWARD) Dalton Rank No. 1 (KPX0051) 6, P158, P278 nation): Njengabantu (KPX0080)	51)	

## transport

Department: Transport **Province of KwaZulu-Natal** 

12.10 WARTBURG- NEW HANOVER ROUTE 6 INBOUND (FORWARD) FROM : Wartburg Rank No. 1 MR25 (KPX0054) Via: P154, MR5 TO (Destination): New Hanover Rank – MR6 (KPX00050)

> OUTBOUND (RETURN) FROM : New Hanover Rank –MR6 – MR25 (KPX0054) Via: MR6, P154 TO (Destination): Wartburg Rank No.1- MR25 (KPX0054)

GAZETTE LGKZNG63-2017-MAR

**REGION: ALL** 

			<b>transport</b> Department: Transport Province of KwaZulu-Natal		GAZETTE LGKZNG63-2017- MAR REGION: ALL
1)	Ар	plication N	lumber: APP0084963	2)	Gazette Number: LGKZNG63-2017-MAR
3)	ĪD	<b>NO</b> . 59051	A NDLOVU 55809085 DALTON TAXI ASSOCIATION (PMB)	4)	Applicant Address: P.O. BOX 646 NEWHANOVER KWAZULU-NATAL
					3230
5)			nce Holder: NOT APPLICABLE APPLICABLE	6)	Existing Licence Holder Address: NOT APPLICABLE
7)	Ту	pe of appli	cation: NEW OPERATING LICENCE	8)	Operating Licence Number: LKNKZN0131027
9)			: MINIBUS	10)	1 X 15 (SEATED) + 0 (STANDING)
11) 12.1		Ŭ	GUNGUNDLOVU		
12.2	2	ROUTE 1 INBOUND FROM : I Via: P50 Longmark TO (Destir (KPC0083 OUTBOUN FROM : I (KPC0083 Via: Lon	nation): Longmarket Street- Adjacent Capital ( ) ND (FORWARD) Longmarket Street- Adjacent Capital Centre Ca	Centre ar Par	Car Park Rank No. 4 k No.4
12.2		ROUTE 2 INBOUND FROM : ( Via: P34 TO (Destir OUTBOUI FROM : ( Via: (N3)	- GREYTOWN JOHANNESBURG (FORWARD) Greytown and Johannesburg 2, P159, MR6, (Greytown- P12, P294, N3) hation): Greytown and Johannesburg ND (RETURN) Greytown and Johannesburg , P294, P12 – Greytown) MR6, P159, P342 hation): Dalton (KPX0051)		

	transport         Department:         Transport         Province of KwaZulu-Natal	GAZETTE LGKZNG63-2017- MAR REGION: ALL
12.3	DALTON – DURBAN ROUTE 3	
	INBOUND (FORWARD) FROM : Dalton Rank No. 1 (KPX0051) Via: P503, P63, P424, MR6, Greytown, Ohrtmann, N3 TO (Destination): Durban	
	OUTBOUND (RETURN) FROM : Durban Via: N3, Ohrtmann, Greytown, MR6, P424, MR25, P63, P503 TO (Destination): Dalton Rank No. 1 (KPX0051)	
12.4	DALTON – TONGAAT ROUTE 4	
	INBOUND (FORWARD) FROM : Dalton Rank No.1 (KPX0051) Via: P581, P156, MR25 (P2-2) TO (Destination): Tongaat	
	OUTBOUND (RETURN) FROM : Tongaat Via: (P2-2), MR25, P181 TO (Destination): Dalton Rank No. 1 (KPX0051)	
12.5	WARTBURG – DALTON ROUTE 5	
	INBOUND (FORWARD) FROM:Wartburg Rank No. 1- MR25 (KPX0054) Via: MR25, P63, P503 TO (Destination): Dalton Rank No. 1 (KPX0051)	
	OUTBOUND (FORWARD) FROM : Dalton Rank No. 1 (KPX0054) Via: P503, P63, MR25 TO (Destination): Wartburg Rank No.1 (KPX0054)	
12.6	NEW HANOVER- PIETERMARITZBURG ROUTE 7	
	INBOUND (FORWARD) FROM : New Hanover Rank – MR6 (KPX0050) Via: MR6, Greytown, Church, Old Market, Longmarket TO (Destination): Longmarket Street Rank No. 4 – Adjacent Capital Centre Ca	ar Park (KPC0083)
	OUTBOUND (RETURN) FROM : Longmarket Street Rank No.4 – Adjacent Capital Centre Car Park (KPC0083) Via: Longmarket, East, Church, Greytown, MR6 TO (Destination): New Hanover Rank – MR6 (KPX0050)	

		<b>transport</b> Department: Transport Province of KwaZulu-I	Natal	GAZETTE LGKZNG63-2017- MAR REGION: ALL
12.7	ROUTE 8 INBOUND FROM : I TO (Destin OUTBOUI FROM : 0	IOVER- GREYTOWN (FORWARD) New Hanover Rank – Mrt nation): Greytown ND (RETURN) Greytown via MR6 nation): New Hanover Ra		
12.8	ROUTE 9 INBOUND FROM : I Via: MR TO (Destin OUTBOUI FROM : I Via: P15	nation): Dalton Rank No. ND (RETURN) Dalton Rank No. 1 (KPX0	.1 (KPX0050) 0050)	
12.9	ROUTE 10 INBOUND FROM : 1 Via: P27 TO (Destin OUTBOUI FROM : 1 Via: P15	BANTU – DALTON O V(FORWARD) Njengabantu 8, P158, P156 nation): Dalton Rank No. ND (FORWARD) Dalton Rank No. 1 (KPX0 6, P158, P278 nation): Njengabantu (KF	0051)	



12.10

## transport

Department: Transport **Province of KwaZulu-Natal** 

WARTBURG- NEW HANOVER ROUTE 6

INBOUND (FORWARD) FROM : Wartburg Rank No. 1 MR25 (KPX0054) Via: P154, MR5 TO (Destination): New Hanover Rank – MR6 (KPX00050)

OUTBOUND (RETURN) FROM : New Hanover Rank –MR6 – MR25 (KPX0054) Via: MR6, P154 TO (Destination): Wartburg Rank No.1- MR25 (KPX0054) GAZETTE LGKZNG63-2017-MAR

**REGION: ALL** 

			transport Department: Transport Province of Kwa2				GAZETTE LGKZNG63-2017- MAR
			a current participation and a sound in a sound and				REGION: ALL
		•	lumber: APP00859	071	2)	Gazette Number: LG	KZNG63-2017-MAR
ļ ,	ΙD	plicant: MI NO. 55101 sociation:		ASSOCIATION	4)	Applicant Address: P.O. BOX 65 WINKELSPRUIT KWAZULU-NATAL KWA-ZULU NATAL 4145	
5)	Ex ID	isting Lice NO. NOT A	nce Holder: NOT A PPLICABLE	APPLICABLE	6)	Existing Licence Hol NOT APPLICABLE	der Address:
7)	Ту	pe of appli	cation: NEW OPE	RATING LICENCE	8)	Operating Licence N	umber: LKNKZN0131192
9)	Ve	hicle Type	: MINIBUS		10)	1 X 15 (SEATED) + 0	(STANDING)
11)	Re	gion: UGU	-OGWINI				
12.1		1. QOLOC	QOLO TO UMZINTO	D :			
			LOQOLO TAXI RA ND RETURN.	NK PICK UP AND PRC	CEED WI	TH ROAD P75 JOININ	G UMZINTO TAXI RANK
12.2		2. QOLOC	QOLO TO DURBAN	:			
	FROM QOLOQOLO TAXI RANK PICK UP AND PROCEED WITH P197 ROAD, FROM P19 TO N2 FREEWAY PROCEEDING TO DURBAN JOYNER ROAD DROP OFF ONLY PROCEED TO M35 ROAD DROP OFF ONLY PROCEED WITH PROSPECTON ROAD JOINING OLD MAIN ROAD ISIPINGO JOINING M35 DROP OFF ONLY PROCEED TO R102 DROP OFF ONLY PROCEED WITH HIMALAYA ROAD DROP OFF ONLY PROCEED TO M4 FREEWAY TO DURBAN RANK IN WARWICK AVENUE AND RETURN USING M4 FREEWAY BACK TO N2 DIRECT AND RETURN TO KWA QOLOQOLO.				ROAD DROP OFF ONLY ING M35 DROP OFF DROP OFF ONLY		
12.3		3. QOLOC	QOLO TO TURTON				
	FROM QOLOQOLO PROCEED WITH P75 PICK UP AND PROCEED WITH LELLOS DRIFT 5 PICK UP PROCEED WITH SPOFU ROAD PICK UP AND PROCEED TO TURNTON RANK AND LOAD BACK TO QOLOQOLO.						
12.4		4. QOLOC	OLO TO PORT SH	IEPSTONE :			
		PROCEED					IFT 5 PICK UP AND PORT SHEPSTONE RANK
12.5		5. NOMO	YI TO DURBAN:				
		DRIFT 5 P TAXI RAN ONLY PRO DROP OF DROP OF	ICK UP A PROCEE K DROP OFF ONL' DCEED WITH N2 F F ONLY PROCEED	ED WITH ROAD P75 PI Y WITH ROAD P22 JOI REEWAY VIA ISIPING WITH M35 DROP OFF WITH M35 DROP OFF	CK UP AN IN P23 RC O DROP ( F ONLY C	ND PROCEED WITH R DAD VIA SCOTTBURG DFF ONLY PROCEED ROSS PROSPECTON	ROCEED WITH LELLOS OAD P197 VIA UMZINTO H TAXI RANK DROP OFF WITH JOYNER ROADE ROAD WITH RANA ROAD ROAD WITH RANA ROAD

		<b>transport</b> Department: Transport <b>Province of KwaZulu-</b>	Natal		GAZETTE LGKZNG63-2017- MAR REGION: ALL
12.6	6. EMAD	JNGENI TO DURBAN			
	UP PROC PROCEEI ISIPINGO OFF ONL	EED WITH ROAD P197 WITH P23 ROAD VIA S THROUGH JOYNER RO Y PROCEED WITH PRO	ROCEED WITHI UMGAI ROA VIA UMZINTO TAXI RANK E SCOTBURGH DROP OFF OI DAD PROCEED WITH M35 E SPECTON ROAD BACK TO AN RANK DROP OFF AND L	DROP OFF ONLY PRO NLY PROCEED WITH DROP OFF ONLY PRO N2 FREEWAY PROC	DCEED WITH P22 I N2 FREEWAY VIA DCEED WITH M35 DROP CEED WITH M4 FREEWAY
12.7	FROM AP	TO TO QOLOQOLO: PROVED TAXI RANK LA LO LOCATION.	AOD AND PROCEED WITH F	P197 AND PROCEED	WITH P75 TO
12.8	FROM AP		AD AND PROCEED WITH M DLO GET TO LOCATION.	4 PROCEED WITH N	2 SOUTH AND PROCEED
12.9	FROM AP	ON TO QOLOQOLO: PROVED TAXI RANK LO QOLO LOCATION.	DAD AND PROCEED TO SP	OFU ROAD PROCEE	D WITH LELLOS DRIFT 5
12.10	FROM AP	SHEPSTONE TO QOLO PROVED TAXI RANK LO O QOLOQOLO LOCATIO	DAD AND PROCEED WITH I	R102 PROCEED SPC	FU ROAD TO LELLAS
12.11	FROM AP	ND PROCEED WITH P1	DAD AN PROCEED N2 SOU 97 TO P75 AND PROCEED '		
12.12	FROM AP		LOAD AND PROCEED WITH TH UMGAI ROAD TO MADU		
12.13	FROM AP	ayı to umzinto : Proved taxı rank lo Hellos' to umzinto T	DAD AND PROCEED WITH I FAXI RANK.	D955 TO LELLOS' DF	RIFT 5 PROCEED WITH

		<b>transport</b> Department: Transport Province of KwaZulu-Natal			GAZETTE LGKZNG63-2017- MAR REGION: ALL
Ap	plication N	lumber: APP0085976	2)	Gazette Number: LGK	ZNG63-2017-MAR
Ap ID As	plicant: W NO. 52041 sociation:	T MATHONSI 50805086 KWA-MASHU TAXI OWNERS	4)	Applicant Address: 52 FOURTH CRESCE CAMPBELLS TOWN PHOENIX KWA-ZULU NATAL 4068	
			6)	Existing Licence Hold NOT APPLICABLE	der Address:
Ту	pe of appli	cation: NEW OPERATING LICENCE	8)	Operating Licence Nu	umber: LKNKZN0123489
Ve	hicle Type	: MINIBUS TAXI	10)	1 X 9-16 (SEATED) + (	0 (STANDING)
Re	gion: GRE	ATER NORTH			
1 Route 1.A Kwa-Mashu Township to Durban Inwards: From Kwa-Mashu taxi Rank to Durban Kwa-Mashu Taxi Rank, into Malandela Road, into Inanda Road, into Inanda Highway, right into N2, into Wester Freeway (N3) along the Western Freeway (N3), left into Berea Road North, into Old Dutch Road, Alice Street, right into Grey Street, left into Commercial, left into Field Street to Soldier's Way Taxi Rank. ALTERNATIVELY: From Commercial Road, right into Gardner Street, right into Pine Street to Western Freeway. Outwards: From Durban back to kwa-Mashu From Soldier's Way Taxi Rank, to Field Street, left into Leopold Street, to Cannongate Road, into Western				itch Road, Alice Street, lank. eway.	
2		· · ·	-		
	2.1 C, D & Ububane F Road, into (N3), left to Field to So ALTERNA	B: Road, right into Isigwegwe Road, into Isipingo Inanda Road, into Inanda Highway, right into b Berea Road North, Old Dutch Road, Alice S Idier's Way Taxi Rank. TIVELY:From Commercial Road, right Gardne	Road, N2, int treet, r	left into Amanzimtoti Ro to Western Freeway (N3 ight into Grey Street, left et, right into Pine Street i	) along Western Freeway into Commercial, left into
<ul> <li>Nkonjane Road, left into Sigwaca Road, right into Phothwe Road, right into Mpangele Road, left into Mcaka Road left into Mkhiwane Road, right into Nyala Road, into Undiondio Road, right into Malandela Road, linanda Road, into Indanda Highway, right into N2 into Western Freeway (N3) East bound, along to Western Freeway (N3), left to Berea Road North, into Old Dutch Road, Alice Street, right into Grey Street, left into Commercial, left into Field to Soldier's Way Taxi Rank.</li> <li>ALTERNATIVELY: From Commercial Road, right into Gardner Street, right into Pine Street to Western Freeway. ALTERNATIVELY: Malandela Road, M25, N2, into Western Freeway (N3).</li> <li>2.3. L &amp; M:</li> <li>Bhejane Road, right into Hlobane Road, left into Luthuli Road, right into Zulu Road, left into Ntombela Road, right into Malandela Road, into Inanda Road, into Inanda Highway, right into N2 Western Freeway (N3) East Bound, along to Western Freeway (N3), left to Berea Road, into Inanda Road, into Indude Road, Alice Street, right into Pine Street, right into Grey Street, left into Commercial, left into Field Street, to Soldier's Way Taxi Rank.</li> <li>ALTERNATIVELY: From Commercial Road, right into Gardner Street, right into Pine Street to Western Freeway ALTERNATIVELY: From Commercial Road, right into Gardner Street, right into Pine Street to Western Freeway ALTERNATIVELY: Malandela Road, M25, N2, into Western Freeway (N3).</li> <li>ALTERNATIVELY: Nyala Road, left into Phithi, into Mdoni Road, Nyala, into Mbondwe Road, right into Sibisi Road, into Mkhwanazi Road, left into Phithi, into Mdoni Road, Nyala, into Mbondwe Road, right into Sibisi Road, into Inanda Highway, right into N2 into Western Freeway (N3).</li> <li>ALTERNATIVELY: Nolandela Koad, North, into Old Dutch Road, Alice Street, right into Grey Street, left into Commercial, left into Field Street, to Soldier's Way Taxi Rank.</li> <li>ALTERNATIVELY: Rom Commercial Road, right into Gardner Street, right into Grey Street, left into Commercial, left into Field Street, to</li></ul>					ela Road, Inanda Road, Vestern Freeway (N3), left Commercial, left into Field, reet to Western Freeway. into Ntombela Road, right eeway (N3) East Bound, right into Grey Street, left creet to Western Freeway. Road, right into Sibisi o Ntombela Road into d, along to Western rey Street, left into
	INTERNA	IIVELY: Malandela Road, M25, N2 into West	ern Fre	eeway (N3).	
	Ap ID As AS Ex ID Ty Ve Re	Applicant: W ID NO. 52041 Association: ASSOCIATIO Existing Lice ID NO. NOT A Type of appli Vehicle Type Region: GRE Note 1.A Inwards: F Kwa-Mash Freeway (I right into G ALTERNA From Com Outwards: From Sold Freeway (I 2 Route 2.A 2.1 C, D & Ububane F Road, into (N3), left to Field to So ALTERNA ALTERNA ALTERNA ALTERNA ALTERNA 2.3 L & M Bhejane R into Malan along to W into Comm ALTERNA ALTERNA ALTERNA ALTERNA ALTERNA ALTERNA	Department: Transport Province of KwaZulu-Natal      Application Number: APP0085976 Applicant: WT MATHONSI ID NO. 5204150805086 Association: KWA-MASHU TAXI OWNERS ASSOCIATION      Existing Licence Holder: NOT APPLICABLE ID NO. NOT APPLICABLE ID NO. NOT APPLICABLE      Type of application: NEW OPERATING LICENCE      Vehicle Type: MINIBUS TAXI Region: GREATER NORTH      Route 1.A Kwa-Mashu Township to Durban Inwards: From Kwa-Mashu Township to Durban Inwards: From Kwa-Mashu Township to Durban Inwards: From Street, left into Commercial, left into Field ALTERNATIVELY: From Commercial Road, right into Gardner Street, right Outwards: From Durban back to kwa-Mashu From Soldier's Way Taxi Rank, to Field Street, left into If reeway (N3), into N2, Inanda Road Off-ramp, Inanda H Prom Soldier's Way Taxi Rank, to Isipingo Road, right into Isigwegwe Road, into Isipingo Road, into Inanda Road, into Inanda Highway, right into (N3), left to Berea Road North, Old Dutch Road, Alice S Field to Soldier's Way Taxi Rank. ALTERNATIVELY: From Commercial Road, right into Isipingo Road, into Inanda Road, into Inanda Highway, right into (N3), left to Berea Road North, Old Dutch Road, Alice S Field to Soldier's Way Taxi Rank. ALTERNATIVELY: From Commercial Road, right into Photh left into Mkhiwane Road, right into N2 into Western Freeway to Berea Road North, into Old Dutch Road, Alice Street, to Soldier's Way Taxi Rank. ALTERNATIVELY: Malandela Road, into Inanda Hig along to Western Freeway (N3), left to Berea Road, North, into Old Dutch Road, Jice Street, to Soldier's Way Taxi Rank. ALTERNATIVELY: Malandela Road, M25, N2, into Wes 2.3 L & M: Bhejane Road, right into Inanda Road, into Inanda Hig along to Western Freeway (N3), left to Berea Road, into Inanda Hig along to Western Freeway (N3), left to Berea Road, into Inanda Hig along to Western Fre	Department: Transport           Province of KwaZulu-Natal           Application Number: APP0085976         2)           Applicant: WT MATHONSI         4)           ID NO. 5204150805086         4)           Association: KWA-MASHU TAXI OWNERS         Association: KWA-MASHU TAXI OWNERS           Association: KWA-MASHU TAXI OWNERS         Association: KWA-MASHU TAXI OWNERS           Association: KWA-MASHU TAXI OWNERS         6)           ID NO. NOT APPLICABLE         6)           Vehicle Type: MINIBUS TAXI         10)           Region: GREATER NORTH         10           Route 1.A Kwa-Mashu Township to Durban Inwards: From Kwa-Mashu taxi Rank to Durban Inwards: From Kwa-Mashu taxi Rank to Durban Kwa-Mashu Taxi Rank, into Malandela Road, into Inanda Roat Freeway (N3) along the Western Freeway (N3). left into Berea right into Grey Street, left into Commercial, left into Field Street ALTERNATIVELY:           From Commercial Road, right into Gardner Street, right into Pii Outwards: From Durban back to kwa-Mashu From Soldier's Way Taxi Rank, to Field Street, left into Leopold Freeway (N3), into N2, Inanda Road Off-ramp, Inanda Highwai           2         Route 2.A From KwaMashu Sections C,D,& B,K & J and L & M 2.1 C, D & B: Ububane Road, right into Isigwegwe Road, into Isipingo Road, Road, into Inanda Road, onto Inanda Highway, right into N2, into (N3), left to Berea Road North, Old Dutch Road, Alice Street, r Field to Soldier'S Way Taxi Rank.           ALTERNATIVELY:From Commercial Road, right into Machathini to Soldier's Way Taxi Rank.	Department: Transport         Transport           Application Number: APP0085976         2)         Gazette Number: LGH           Applicant: WT MATHONSI ID NO. 5204150805086         4)         Applicant Address: 52 FOURTH CRESCE           Association: KWA-MASHU TAXI OWNERS ASSOCIATION         4)         Applicant Address: 52 FOURTH CRESCE           Existing Licence Holder: NOT APPLICABLE ID NO. NOT APPLICABLE         6)         Existing Licence Hold NOT APPLICABLE           Type of application: NEW OPERATING LICENCE         8)         Operating Licence Not Not APPLICABLE           Type of application: NEW OPERATING LICENCE         8)         Operating Licence Not Not APPLICABLE           Teggion: GREATER NORTH         10)         1 X 9-16 (SEATED) + 1           Route 1.4 Kwa-Mashu taxi Rank to Durban Inwards: From Kwa-Mashu taxi Rank to Durban Inwards: From Kwa-Mashu taxi Rank to Durban Inwards: From Soldier's Way Taxi Rank, Into Malandela Road, into Inanda Road, into Inanda Highway, J Freeway (N3) along the Western Freeway (N3), left into Berea Road Noth, into Old Duright into Grey Street, left into Commercial, left into Field Street to Soldier's Way Taxi Rank. ALTERNATIVELY: From Commercial Road, right into Gardner Street, right into Pine Street to Western Free Outwards: From Junada Road Off-ramp, Inanda Highway, Malandela Road.           2         Route 2.A From KwaMashu Sections C.D.& B.K & J and L & M to Durban (N3), left to Berea Road North, Ol Duch Road, Alice Street, right into Pine Street i Freeway (N3), into N2, Inanda Road, Might Gardner Street, right into Pine Street i Freeway (N3), into Nanda Highway, rig

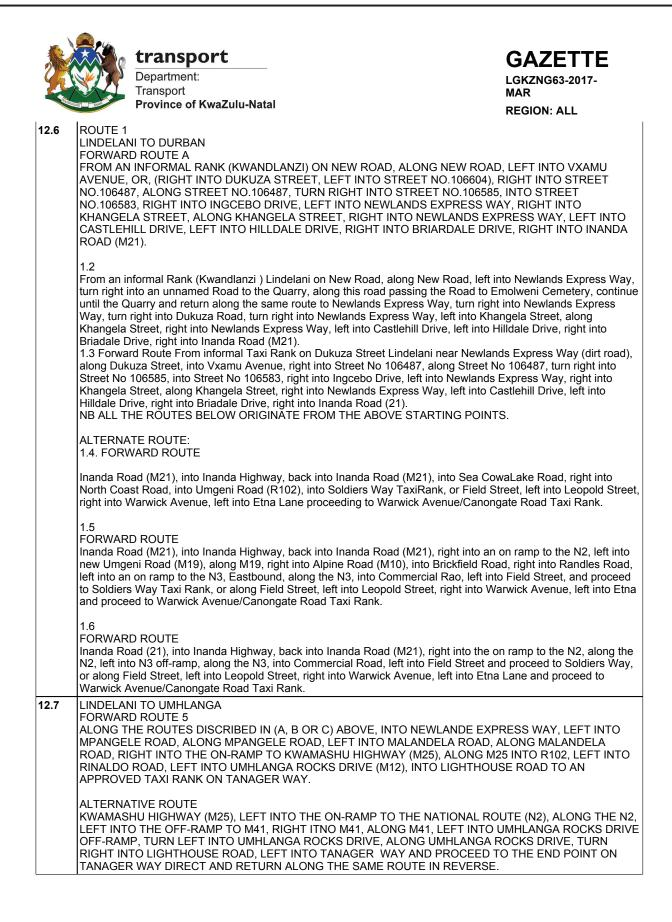
	transport         Department:         Transport         Province of KwaZulu-Natal	GAZETTE LGKZNG63-2017- MAR REGION: ALL
12.3	Route 3 A From approved Taxi Rank in Kwa-Mashu to approved Taxi Rank in direct and return. . Along Malandela Road, left into Bhejane Road, along Bhejane Road, left into right into Bhungezi Road, right into Ntuzuma Access, right into M25 on- ramp a . Along Malandela Road, left into Bhejane Road, right into Zulu Road, left into I Road and proceed to Crossroads Taxi Rank. . From the Rank at Kwa-Mashu Station along anhy of the routes above into and Inanda Road, right into the N2, right into M19, along the M19, into St.John Ave (M31), left into Crompton Road, right into Hill Street and proceed to the Taxi Rank	Sibisi Road, right into Nyala Road, and proceed to Bester's Taxi Rank. Ntombela Road, left into Malandela d along Malandela Road, into enue, right into Old Main Road
12.4	Route 4.A. From approved Taxi Rank in Kwa-Mashu to approved Taxi Rank in Along Malandela Road, right into M25, left into the N2, along the N2 left into M Street, left into Ireland Street, right into Wick Street,right into R102, proceed all Stenger direct and return.	41, along the M41 right into Wick
12.5	Route 5.A. Kwa-Mashu to Pinetown Malandela Road, Inanda Road, Inanda Highway, right into the M19, along M19 Beviss Road,right into Old Main Road (M31),left into Crompton Street, right into Rank in Hill Street.	
12.6	Route 6.A. Kwa-Mashu to Verulam via Ghandi Hospital Kwa-Mashu Station, into Malandela Road, into Hunslet Road, right into Aberda left into R102, along R102, right into Wicks Street, left into Ireland Street, right Street, left into R102, along R102, right into Northern Drive, right into Phoenix Road, into Ntuzuma Access Road, left into Bhungezi Road, left into Nyala, righ the Rank on Malandela Road at Kwa-Mashu Station.	into Moss Street right into Wicks Highway, right into Industrial Park
12.7	Route 7.A. Kwa-Mashu Taxi Rank to Point Inwards: From Kwa-Mashu Taxi Rank into Malandela Road, into M25 into North Coast F Argyle Road, right into Brickhill Road, into Point Road, direct and return. Outwards: From Point Road, right into Bayterrace Road, right into Stanger Street, into Arg M25, left into Malandela Road, into Kwa-Mashu Taxi Rank.	, , , , , , , , , , , , , , , , , , , ,
12.8	Route 8.A. Kwa-Mashu Taxi Rank to B & D Routes From Kwa-Mashu B Rank to Kwa-Mashu Taxi Rank (Umsunduzi Road) into Ar left into Isihlabelelo Road, left into Sikhindi Road, left into Giya Road, right into Phephelo Road, right into Mqhino Road, right into Thabatha Road, right into Si Isihlabelelo Road, via Umbando Road, into Sigwegwe Road, into Umsunduzi F (Umsunduzi Rank) and back with the same route to C,B & D.	ikhindi Road and back to
12.9	Route 9.A. Crossroads Taxi Rank to Kwa-Mashu Station via C & D 1. From Crossroads Taxi rank to C & D via Malandela Road, into Ububane Roa into Ingome Road, right into Amanzimtoti Road, right into Isipingo Road and re 2. From Crossroads Taxi Rank to Kwa-Mashu Station via Malandela Road, rigl Zulu Road, left into Luthuli Road, right into Ndlondlo Road, right into Hlobani R Kwa-Mashu Taxi Rank (Malandela Road) and return along the same route.	turn back along the same route. ht into Ntombela Road, right into

	transport transport	GAZETTE
Gan	Department: Transport	LGKZNG63-2017-
	Province of KwaZulu-Natal	MAR REGION: ALL
	Route 10.A. Kwa-Mashu Taxi Rank to L & M (Within Township	))
	<ul> <li>10.1. From Kwa-Mashu to CrossRoads</li> <li>Kwa-Mashu Taxi Rank to Crossroad via Malandela Road, left</li> <li>Ndlondlo Road, left into Luthuli Road, right into Zulu road, left</li> <li>(Crossroad Taxi Rank).</li> <li>10.2 From Kwa-Mashu to M Section (Nhlungwane)</li> <li>From Kwa-Mashu Taxi Rank via Malandela Road left into Bhe</li> <li>Road, right into Nyala Road, left into Bungezi Road, right into I</li> <li>Taxi Rank and return along the same route.</li> <li>10.3 From Kwa-Mashu to Bester</li> <li>From Kwa-Mashu Taxi Rank to Bester via Malandela Road, in</li> <li>Nyala Road, right into Bungezi Road, right into Nyala Road, right into Nyala Road, right into Bungezi Road, right into Bungezi route.</li> <li>10.4 From Kwa-Mashu to L Section</li> <li>Kwa-Mashu Taxi Rank into Malandela Road, into Bhejane Roa</li> <li>Ingcebo Drive, left into Imbondwe Road, left into Phithi Road, of</li> <li>10.5 From Kwa-Mashu Taxi Rank into Malandela Road, into Bhejane Roa</li> <li>Ingcebo Drive, left into Imbondwe Road, left into Phithi Road, of</li> <li>10.5 From Kwa-Mashu Taxi Rank into Malandela Road, into Bhejane Roa</li> <li>Ingcebo Drive, left into Imbondwe Road, left into Phithi Road, of</li> <li>10.5 From Kwa-Mashu Taxi Rank into Malandela Road, into Bhejare Roa</li> <li>Ingcebo Drive, left into Imbondwe Road, left into Phithi Road, of</li> <li>10.5 From Kwa-Mashu Taxi Rank into Malandela Road, into Bhejare Roa</li> <li>Ingrey Left into Mbondwe Road, left into Egugwini Street, left in return along the same route.</li> <li>10.6 Kwa-Mashu Taxi Rank to K &amp; J</li> <li>From Kwa-Mashu Taxi Rank into Malandela Road, right into N</li> <li>Mpangele Road, left into Phothwe Road, left into Qophamuthi</li> <li>Road left into Malandela Road, and return to the Rank.</li> </ul>	into Ntombela Road into Malandela Road jane Road, left into Nyala Road left into Mpukane Ntuzuma Acess Road, right into M25, into Bester to Bhejane Road, left into Sibisi Road, right into s Road, to Bester Rank and return along the same d, left into Nyala Road, into Mbondwe road,right into lirect and return. ne Road, left into Nyala Road, into Undiyazana to Umathinta Drive, left into Ibohlololo Drive, and lkhiwane Road, left into Mcaka Road, right into
12.11	CONDITIONS: 1. PASSENGERS MAY BE PICKED UP AND /OR SET DOWI DESIGNATED TAXI RANKS OR TAXI STOPS, WHICH SH/	
	STOPS. 2. ENTRY OR RANKING ON PRIVATE PROPERTY IS NOT F THE WRITTEN PERMISSION OF THE LANDLORD, A COP	PERMITED WITHOUT
	BE SUPPLIED TO THE BOARD. 3. WITHOUT HAVING ENTERED INTO AN AGREEMENT WI ON A COMMON ROUTE AS CONTEMPLATED BY SECTION 22 OF 2000, THE PICKING UP OR SETTING DOWN OF PA	NN 88(2)(B)OF ACT ASSENGERS ON
	SUCH ROUTE IS NOT PERMITTED. A COPY OF SUCH AO SUPPLIED TO THE BOARD. 4. A RANKS,WHETHER ON-STREET OR OFF-STREET,ONL CAN BE ACCOMODATED IN THE DEMARCATED AREA M	Y THE TAXIS THAT
Ę	RANK. EXCESS VEHICLES MUST HOLD ELSEWHERE. 5. RANK PERMITS OR LETTERS OF AUTHORITY MUST BE RESPECT OF ALL RANKS IN MUNICIPAL AREA, IN PARTI TOWNS AND CITIES AND IN PARTICULAR INTER-PROVI DESTINATIONS.	CULAR MAJOR
	6. THE ALLOCATION OF ANY ROUTE OR PORTION OF A F TO THE CONDITION THAT IT HAS BEEN APPROVED ANI IN GOOD FAITH AND THAT SUCH ROUTE WILL BE INVA TRANSPIRE THAT THE ROUTE OR PORTION THEREOF	D AND ALLOCCATED LID SHOULD IT
	CAUSED CONFLICT DUE TO IT HAVING BEEN APPROVE INCORRECT OR FALSE INFORMATION SUPPLIED TO TH RESULT OF AN ERRORS. IN SUCH INSTANCE THE OPE	ED BASED ON IE BOARD OR AS A RATING LICENCE
	MUST BE RETURNED TO THE BOARD FOR CORRECTIC 7. THE VEHICLE MUST BE COVERED BY MOTOR VEHICLE WELL AS PERSONAL LIABILITY INSURANCE.	

			transport Department: Transport Province of KwaZulu-Natal		GAZETTE LGKZNG63-2017- MAR REGION: ALL
1)	Ар	plication N	lumber: APP0085986	2)	Gazette Number: LGKZNG63-2017-MAR
3)	ΙD	plicant: SE NO. 76051 sociation:		4)	Applicant Address: 149 JACKCASTLE AVENUE NEWLANDS WEST 4037
5)			nce Holder: NOT APPLICABLE PPLICABLE	6)	Existing Licence Holder Address: NOT APPLICABLE
7)	Ту	pe of appli	cation: NEW OPERATING LICENCE	8)	Operating Licence Number: LKNKZN0145584
9)	Ve	hicle Type	: MINIBUS TAXI	10)	1 X 9-16 (SEATED) + 0 (STANDING)
11)	Re	gion: GRE	ATER NORTH		
12.1	-	From Linde	ANI TO KWAMASHU STATION – TOWN CE elani Taxi Rank along the routes detailed abo	ve with eed alc	in Lindelani area, into Newlands Express Way, left ng Malandela Road to KwaMashu Main/Malandela same Route in reverse.

	transport         Department:         Transport         Province of KwaZulu-Natal	GAZETTE LGKZNG63-2017- MAR REGION: ALL			
12.2	APPROVED ROUTES LINDELANI TAXI ASSOCIATION				
	Route 1 LINDELANI TO DURBAN				
	1.1 FORWARD ROUTE				
	From an informal Rank (KwaNdlanzi), Lindelani on New Road, along New (right into Dukuza Street, left into Street No.106604), right into Street No.1 right into Street No.106585, into Street No.106583, right into Ingcebo Driv into Khangela Street, along Khangela Street, right into Newlands Express Hilldale Drive, right into Briardale Drive, right into Inanda Road (M21).	106487, along Street No.106487, turn /e, left into Newlands Express Way, right			
	1.2 FORWARD ROUTE				
	From an informal Rank (KwaNdlanzi), Lindelani on New Road, along New turn right into an unnamed Road to the Quarry, along this road passing the until the Quarry and return along the same route to Newlands Express Wa Way, turn right into Dukuza Road, turn right into Newlands Express Way, Khangela Street, right into Newlands Express Way, left into Castlehill Drive Briardale Drive, right into Inanda Road (M21).	e Road to Emolweni Cemetry, continue ay, turn right into Newlands Express left into Khangela Street, along			
	1.3 FORWARD ROUTE				
	From an informal Taxi Rank on Dukuza Street Lindelani near Newlands E Street, into Vxamu Avenue, right into Street No.106487. along Street No.1 into Street No.106583, right into Ingcebo Drive, left into Newlands Express Khangela Street, right into Newlands Express Way, left into Castlehill Driv Briardale Drive, right into Inanda Road (M21).	106487, turn right into Street No.106585 s Way, right into Khangela Street, along			
	N.B. ALL THE ROUTES BELOW ORIGINATE FROM THE ABOVE STARTING POINTS.				
	ALTERNATE ROUTE: 1.4 FORWARD ROUTE				
	Inanda Road (m21), into Inanda Highway, back into Inanda Road (M21), i Coast Road, into Umgeni Road (R102), into Soldiers Way, right into Pine Soldiers Way Taxi Rank, OR Field Street, left into Leopold Street, right int proceeding to Warwick Avenue/Canongate Road Taxi Rank.	Street into Field Street and proceed to			
	1.5 FORWARD ROUTE				
	Inanda Road (M21), into Inanda Highway, back into Inanda Road (M21), r New Umgeni Road (M19), along M19, right into Alpine Road (M10), into B left into an on-ramp to the N3, Eastbound, along the N3, into Commercial to Soldiers Way Taxi Rank, OR along Field Street, left into Leopold Street Etna Lane and proceed to Warwick Avenue/Canongate Road Taxi Rank.	Brickfield Road, right into Randles Road, Road, Road, left into Field Street, and proceed			
	1.6 FORWARD ROUTE				
	Inanda Road (M21), into Inanda Highway, back into Inanda Road (M21), r the N2, left into the N3 off-ramp, along the N3, into Commercial Road, left Soldiers Way, OR along Field Street, left into Leopold Street, right into Wa proceed to Warwick Avenue/Cannongate Road Taxi Rank.	t into Field Street and proceed to			

		<b>transport</b> Department: Transport Province of KwaZulu-Natal		GAZETTE LGKZNG63-2017- MAR REGION: ALL
12.3	FORWAR INANDA F ROAD, RI BRICKHIL INTO ORI STREET,	GHT IÌNO ÑORTH COAST R .L ROAD, INTO POINT ROAD DINANCE ROAD, LEFT INTO AND PROCEED TO SOLDIEI	IGHWAY, BACK INTO INANDA ROAD (M21 OAD, INTO UMGENI ROAD, LEFT INTO AF , RIGHT INTO BAY TERRACE, RIGHT INTO SOLDIERS WAY, RIGHT INTO QUEEN STR RS WAY TAXI RANK, OR, LEFT INTO LEOF . LANE AND PROCEED TO WARWICK AVE	ÓGYLE ROAD, RIGHT INTO O STANGER STREET, LEFT REET, RIGHT INTO FIELD POLD STREET, RIGHT INTO
12.4	FORWAR 2.1 INANDA F ROAD (M: ROAD, RI RIGHT IN 2.2 ALONG T ROAD, LE KYALAMI	THE N2, RÍGHT INTO UMGE 32), INTO SHEPSTONE ROA GHT INTO ST. JOHN'S AVEN TO HILL STREET AND PROC HE ABOVE ROUTES, INTO C FT INTO ALBERT STREET, I ROAD, RIGHT INTO HILLCLI	IGHWAY , BACK INTO INANDA ROAD (M2 NI ROAD (M19), ALONG M19,, TURN RIGH O (M32), OR LEFT INTO CHELSEA AVENU UE, RIGHT INTO OLD MAIN ROAD, LEFT I EED TO THE END POINT DIRECT AND RE LD MAIN ROAD, INTO RICHMOND ROAD, RIGHT INTO MALCOLM ROAD, RIGHT INTO MB ROAD, LEFT INTO TRAFFORD ROAD, NDER ROAD DIRECT AND RETURN.	IT INTO BLAIR ATHOLL E. LEFT INTO ESCOM NTO CROMPTON ROAD, ETURN. RIGHT INTO ALEXANDER D CIRCUIT ROAD, INTO
12.5	FORWAR ROUTE 4 ALONG T EXPRESS MALANDE	- HE ROUTES DETAILED ABO S WAY, LEFT INTO MPANGE	VE WITHIN LINDELANI AREA (A, B OR C), E ROAD, LEFT INTO MALANDELA ROAD IAIN/MALANDELA ROAD TAXI RANK AT T	AND PROCEED ALONG



	transport         Department:         Transport         Province of KwaZulu-Natal	GAZETTE LGKZNG63-2017- MAR REGION: ALL
12.8	LINDELANI TO PHOENIX TAXI RANK FORWARD ROUTE 3 INTO DUKUZA STREET, INTO VXAMU DRIVE, RIGHT INTO IHO DRIVE, LEFT INTO NTUZUMA ACCESS ROAD, INTO INDUSTR HIGHWAY, RIGHT INTO PARTHENON STREET, LEFT AND PRO AND RETURN ALONG THE SAME ROUTE IN REVERSE.	IAL PARK ROAD, LEFT INTO PHOENIX
12.9	N.B. ALL THE ROUTES BELOW (ROUTES 1-7) ORIGINATE FRO FORWARD ROUTE 1A INANDA ROAD (M21), INTO INANDA HIGHWAY, BACK INTO IN, ROAD, RIGHT INTO NORTH COAST ROAD, INTO UMGENI ROA FIELD STREET AND PROCEED TO SOLDIERS WAY TAXI RAN LEOPOLD STREET, RIGHT INTO WARWICK AVENUE, LEFT IN AVENUE/CANONGATE ROAD TAXI RANK.	ANDA ROAD (M21) INTO SEA COW LAKE AD, INTO SOLDIERS WAY, RIGHT INTO K, OR ALONG FIELD STREET, LEFT INTO
12.10	RETURN ROUTE (1.4) 7.1. DURBAN TO LINDELANI From Canongate Road /Warwick Avenue Taxi Rank, right into Etn. Street, left into Albert Street, into Umgeni Road, along Umgeni Ro. Lake Road, into Inanda Road (M21), into Inanda Highway, left into Drive, right into Castlehill Drive, left into Newlands Express Way an 1.1,1.2,or 1.3 above in reverse direction. 7.2 ALTERNATIVELY Inanda Road (M21), left into Briadale Drive, left into Hilldale Drive, Express Way and proved to Lindelani using any of routes 1.1, 1.2	ad, into North Coast Road, left into Sea Cow Newlands West Drive, along Newlands West nd proceed to Lindelani using either Route right into Castlehill Drive, right into Newlands
12.11	RETURN ROUTE (1.6) 7.3 From Canongate Road/Warwick Avenue Taxi Rank, right into Etna Street, right into Alice Street, right into Market Road, right into Leo Western Freeway (N3), into the on- ramp to the N2, along the N2, Inanda Road (M21, into Inanda Highway, and proceed as per the r above.	a Lane, left into Warwick Avenue, right into Alice pold Street, into Canongate Road, into the left into the off-ramp to Inanda Road, left into
12.12	RETURN ROUTE 1B FROM SOLDIERS WAY TAXI RANK, RIGHT INTO FIELD STREE ROAD (R102), INTO NORTH COAST ROAD, LEFT INTO SEA CO ALONG INANDA ROAD, INTO INANDA HIGHWAY AND CONTIN 1C ABOVE. ALTERNATIVELY FROM SOLDIERS WAY TAXI RANK, RIGHT INTO FIELD STREE LEOPOLD STREET, INTO CANONGATE ROAD, INTO THE N3, N ON-RAMP TO THE N2, ALONG THE N2, LEFT INTO INANDA RO (M21), INTO INANDA HIGHWAY AND CONTINUEAS PER ANY O	DŴ LAKE ROAD, INTO INANDA ROAD (M21), IUE AS PER THE RETURN ROUTES IN 1A OR ET, LEFT INTO LEOPOLD STREET, ALONG WESTBOUND, ALONG THE N3, INTO THE DAD OFF-RAMP, LEFT INTO INANDA ROAD
12.13	ALTERNATIVELY 7.5 From Soldiers Way Taxi Rank, right into Field Street, left into Leop Cannongate Road, into the N3, Westbound, along the N3, into the Inanda Road off ramp, left into Inanda Road (m21), into Inanda Hig routes.	oold Street, along Leopold Street, into on- ramp to the N2, along the N2, left into

		<b>transport</b> Department: Transport Province of KwaZulu-Natal		GAZETTE LGKZNG63-2017- MAR REGION: ALL
12.14	FORWAR	) ROUTE		
	1.7 LINDE	ELANI TO POINT		
	Coast Roa right into E Street, rigl	ad (M21), into Inanda Highway, back in Id, into Umgeni Road(R102), left into Ar Iay Terrace, right into Stanger Street, le It into Field Street, and proceed to Sold Ivenue, left into Etna Lane and proceed	gyle Road, right into Brickhill Road, ft into Ordnance Road, left into Solo iers Way Taxi Rank, OR left into Le	into Point, into Point Road, diers Way, right into Queen opold Street, right into
12.15	FORWAR	) ROUTE		
	3. LINDEL	ANI TO PHOENIX TAXI RANK		
	into Ithend	elani Taxi Rank on Dukuza Street, along ele Drive, left into Ntuzuma Access Roa enon Street, left and proceed to Phoenix	d, into Industrial Park Road, left inf	o Phoenix Highway, right
12.16	FORWAR	D ROUTE		
	5.1. From Mpangele KwaMash Umhlanga	ANI TO UMHLANGA Lindelani Taxi Rank, along the routes d Road, along Mpangele Road, left into N J Highway (M25), along M25 into R102, Rocks Drive (M12), into Lighthouse Ro anager Way direct and return along the	lalandela Road, along Malandela R left into Rinaldo Road, left into Um ad, left into Tanager Way and proc	oad, right into the on-ramp to hlanga Rocks Drive, along
	ALTERNA	TE 2		
	ramp to M Drive, alor	lashu Highway (M25), left into the on-ra 41, right into M41, along M41, left into L Ig Umhlanga Rocks Drive, turn right into Taxi Rank on Tanager Way direct and r	Imhlanga Rocks Drive off-ramp, tur b Lighthouse Road, left into Tanage	n left into Umhlanga Rocks r Way and proceed to the
12.17	FORWAR	D ROUTE		
	From Lind (M21), into into Prosp Old South	ANI TO ISIPINGO elani Taxi Rank, along the routes within o Inanda Highway, into Inanda Road, tur ecton/Isipingo off-ramp, turn right into P Coast Road and proceed to the approv ng the same route in reverse	n right into the N2 on-ramp, into the rospecton Road (R102), along Pros	e N2, along the N2, turn left specton Road, turn left into
12.18	7.4. From Coast Roa	ROUTE (1.5) Soldiers Way Taxi Rank, right into Field Id, left into Sea Cow Lake Road, into Ina s per the return routes in 7.1 or 7.3 abo	anda Road (21), along Inanda Road	

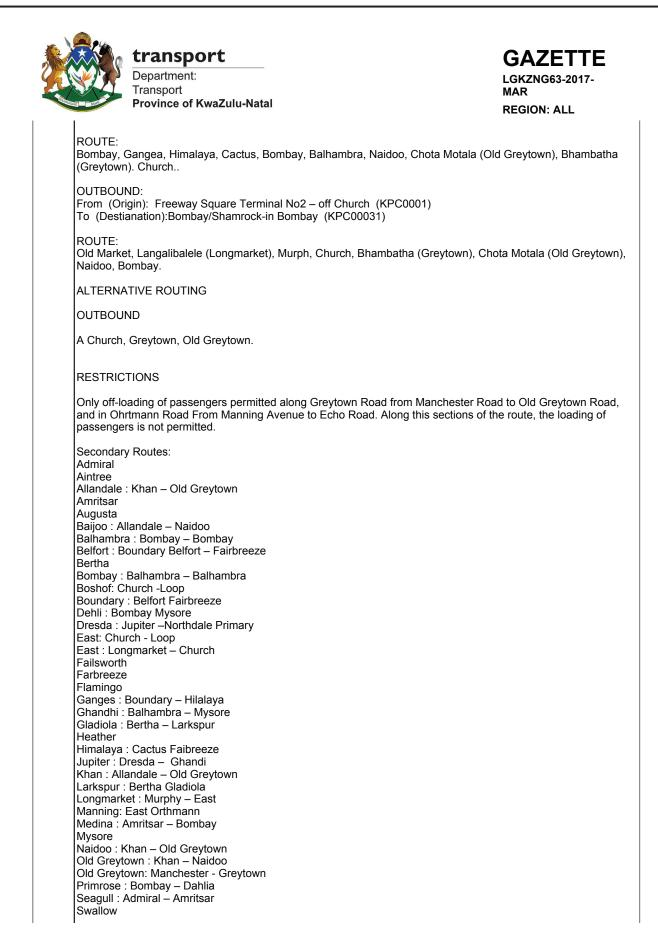
			<b>transport</b> Department: Transport Province of KwaZulu-Natal			GAZETTE LGKZNG63-2017- MAR REGION: ALL
1)	Ар	plication N	lumber: APP0086030	2)	Gazette Number: LG	KZNG63-2017-MAR
3)	ID As	NO. 70092	MAPHUMULO 65623086 ZAMOKUHLE TAXI ASSSOCIATION (PO	<b>4)</b> RT	Applicant Address: P O BOX 12127 ANERLEY KWAZULU-NATAL 4240	
5)	Ex ID	isting Lice NO. NOT A	nce Holder: NOT APPLICABLE PPLICABLE	6)	Existing Licence Hol NOT APPLICABLE	der Address:
7)	Ту	pe of appli	cation: NEW OPERATING LICENCE	8)	Operating Licence N	umber: LKNKZN0129981
9)	Ve	hicle Type	: MINIBUS	10)	1 X 15 (SEATED) + 0	(STANDING)
11)	Re	gion: UGU	-OGWINI			
12.1		1. PORT S	SHEPSTONE TO DURBAN:			
	PORT SHEPSTONE ALONG RYDER STREET JOINING R102 TO HIBBERDENE LOAD HIBBERDENE, FAFA, UMKOMAAS, AMANZIMTOTI JOINING JOURNEY ROAD TO OFF LOAD ISIPHINGO, REUNION, WEMA TO BROOK STREET 61, AND RETURN TO PORT SHEPSTONE OFFLOAD, UMTHWALUME, HIBBERDENE TO PORT SHEPSTONE TAXI RANK RYDER STREET. RESTRICTION:					
12.2		-	TO PORT SHEPSTONE - NO PICK ON TH SHEPSTONE TO UMZINTO		O BEI ONE NEADHIN	
	PORT SHEPSTONE TAXI RANK ALONG RYDER STREET JOINING R102 TO HIBBERDEN JOINING SEZELA ROAD TO UMZINTO TAXI RANK, AND RETURN TO PORT SHEPSTONE TAXI RANK OFF LOAD FAFA, HIBBERDENE DIRECT TO PORT SHEPSTONE TAXI RANK					
12.3		PORT SHI OFFLOAD PORT SHI	SHEPSTONE TO MTATA EPSTONE TAXI RANK TO MANDELA DR MT AYLIFF, QUMBU, TSOLO, MT FREE EPSTONE. OFFLOAD PADDOCK, MURCI NE TAXI RANK	TO UMTA	ATA TO MADERIA STR	EET, AND RETURN TO
12.4		PORT SHI WINKELSI	SHEPSTONE TO JOHANNESBURG: EPSTONE TAXI RANK TO RYDER STREE PRUIT TO UMBUMBULU TO PIETERMAR ARROW ROAD ANDERSON STREET, TO JRN.	RITZBURG	G TO M2 WEST JOHAN	INESBURG, INTO AND

			transport Department: Transport Province of KwaZ				GAZETTE LGKZNG63-2017- MAR REGION: ALL
1)	Ар	plication N	lumber: APP00860	31	2)	Gazette Number: LG	KZNG63-2017-MAR
3)	ID As	<b>NO</b> . 70092		ASSSOCIATION (PORT	4) -	Applicant Address: P O BOX 1227 ANERLEY KWAZULU-NATAL 4240	
5)			nce Holder: NOT A APPLICABLE	PPLICABLE	6)	Existing Licence Hol NOT APPLICABLE	der Address:
7)	Ту	pe of appli	cation: NEW OPEF	ATING LICENCE	8)	Operating Licence N	umber: LKNKZN0129982
9)		•••	: MINIBUS TAXI		10)	1 X 9-16 (SEATED) +	0 (STANDING)
11)	Re	gion: UGU	-OGWINI				
12.1	1. PORT SHEPSTONE TO DURBAN: PORT SHEPSTONE ALONG RYDER STREET JOINING R102 TO HIBBERDENE LOAD HIBBERDENE, FAFA, UMKOMAAS, AMANZIMTOTI JOINING JOURNEY ROAD TO OFF LOAD ISIPHINGO, REUNION, WEMA TO BROOK STREET 61, AND RETURN TO PORT SHEPSTONE OFFLOAD, UMTHWALUME, HIBBERDENE TO PORT SHEPSTONE TAXI RANK RYDER STREET. RESTRICTION: DURBAN TO PORT SHEPSTONE - NO PICK ON THE WAY TO BEFORE REACHING PORT SHEPSTONE.						
12.2		2. PORT SHEPSTONE TO UMZINTO PORT SHEPSTONE TAXI RANK ALONG RYDER STREET JOINING R102 TO HIBBERDEN JOINING SEZELA ROAD TO UMZINTO TAXI RANK, AND RETURN TO PORT SHEPSTONE TAXI RANK OFF LOAD FAFA, HIBBERDENE DIRECT TO PORT SHEPSTONE TAXI RANK					
12.3		PORT SH OFFLOAD PORT SH	MT AYLIFF, QUME	TATA NK TO MANDELA DRIVE BU, TSOLO, MT FREE TO AD PADDOCK, MURCHIS	D UMTA	ATA TO MADERIA STR	EET, AND RETURN TO
12.4		PORT SH WINKELS	PRUIT TO UMBUMI ARROW ROAD ANI	DHANNESBURG: NK TO RYDER STREET BULU TO PIETERMARIT DERSON STREET, TO V	ZBURG	G TO M2 WEST JOHAN	INESBURG, INTO AND

Z	Department: Transport Province of KwaZulu-Natal		GAZETTE LGKZNG63-2017- MAR REGION: ALL
1) /	Application Number: APP0086077	2)	Gazette Number: LGKZNG63-2017-MAR
	Applicant: R GOOLAM ID NO. 6710115044081 Association: NORTHERN SUBURBS TAXI ASSOCIATION	4)	Applicant Address: 55 BRIXHAM ROAD ORIENT HEIGHTS KWAZULU-NATAL KWA-ZULU NATAL 3201
	Existing Licence Holder: NOT APPLICABLE ID NO. NOT APPLICABLE	6)	Existing Licence Holder Address: NOT APPLICABLE
7) 1	Type of application: NEW OPERATING LICENCE	8)	Operating Licence Number: LKNKZN0122277
9) <b>\</b>	Vehicle Type: MINIBUS	10)	1 X 10 (SEATED) + 0 (STANDING)
11) F	Region: UMGUNGUNDLOVU		

		<b>transport</b> Department: Transport Province of KwaZulu-Natal	GAZETTE LGKZNG63-2017- MAR REGION: ALL	
12.1	1. NORTH	HDALE NO.1 - DUNVERIA		
		) igin): Bombay / Regina Terminus – in Bombay (KF nation): Freedom Square Terminal No- Church (KP		
	ROUTE: Bombay,	Regina, Springvale, Bombay, Chota Motala (Old G	reytown), Bhambahtha (Greytown), Church.	
	ОИТВОИ	IND		
		igin): Freedom Square Terminal No. off Church KF nation): Bombay / Regina Terminus – in Bombay(I		
	ROUTE: Old Marke	et, Langalibalele (Longmarket), Murphy, Church, B	ombay, Springvale, Regina, Bombay.	
	ALTERNA	ATIVE ROUTING		
	OUTBOU	IND		
	A Church	, Greytown, Old Greytown, Bombay, Springvale, Re	gina, Bombay.	
	RESTRIC	CTIONS		
	Only off-loading of passengers permitted along Greytown Road from Manchester Road to Old Greytow and in Orhrtmann Road from Manning Avenue to Echo Road. Along thissection of the route, the loading passengers is not permitted.			
	Secondar	ry Routes:		
	Allandale Amod : Ka Arthur Baijoo : A	ry Routes: : Khan – Old Greytown arachi – Old Greytown Ilandale – Naidoo : Bombay/Regina Terminus – Springvale		
		Church –Loop		
		Dehli – Old Greytown		
		urch – Loop h		
		Dld Greytown – Manchester		
		landale _ Old Greytown		
	Longmark	- ket : East – Murphy shop -East		
	Manchest	I I I I I I I I I I I I I I I I I I I		
	Mattison	Khan – Old Greytown		
	Ohrthmar	ff : Greytown – Manning ff : Greytown – Royston		
		Bomay – Bombay		
	Royston :	Manning Rosedale Kitty Boyd – Old Greytown		
		Karachi –Old Greytown Road		

		<b>transport</b> Department: Transport Province of KwaZulu-Natal	GAZETTE LGKZNG63-2017- MAR REGION: ALL
12.2	2.NORTH	DALE N0.2 –BOMBAY	
		) igin): Ghandi/ Madurai-in Madurai (KPR0024) nation): Freedom Square Terminal No2 –off Church (KP0001)	
	ROUTE: Ghandi, B	ombay, Chota Motala (Old Greytown), Bhambatha (Greytown), Church.	
	ОИТВОИ	ND	
		gin): Freedom Square Terminal No 2- off Church (KPC0001) nation): Ghandi/Madurai-in Madurai (KPR0024)	
	A Church,	greytown,Old Greytown, Bombay, Ghandi.	
	RESTRIC	TIONS	
	and in Oh	bading of passengers permitted along Greytown Road from Manchester Roa rtmann Road from Manning Avenue to Echo Road. Along this section of the rs is not permitted.	
49.2	Bombay : Boshop: C Brandaw : Cassimjee Chetty : B East : Chu East : Chu East : Lon Failsworth Gaysingh Ghandi : L Hardev Jaipur Jewirial : I Jinnah : S Krishnan : Lahore : E Longmark Lotus : Bo Manning: Mysore : I Nulliah : C Old Greyti Old Greyti Sarojini: E Sharjah : Soni : Jinr Veerappa	<ul> <li>Bombay – Jaipur</li> <li>Ghandi – Sharjah</li> <li>Church -Loop</li> <li>Bombay – Lotus</li> <li>ombay – Nullah</li> <li>rich -Loop</li> <li>Igmarket – Church</li> <li>congmarket – Sharjah</li> <li>Bombay – Veerrappa</li> <li>harjah –Sono</li> <li>Nulliah – Lotus</li> <li>Bombay – Mursore</li> <li>et : Murphy – East</li> <li>mbay – Hardev</li> <li>East - Orthmann</li> <li>Lahore – Old Greytown</li> <li>Chetty – Krishnan</li> <li>own : Bombay – Mysore</li> <li>owni. Manchester – New Greytown</li> <li>Bombay – Ghandi</li> <li>Bombay – Ghandi</li> <li>ah – sanjeevi</li> </ul>	
12.3	3 NORT	HDALE N03 – BALHAMBRA WAY	
		) igin): Bombay/Shamrock –in Bombay (KPC0001) ination): Freedom Square Terminal No2 –off Church (KPC0001)	





Wren

transport

Province of KwaZulu-Natal

GAZETTE LGKZNG63-2017-MAR **REGION: ALL** 

		<b>transport</b> Department: Transport Province of KwaZulu-Natal		GAZETTE LGKZNG63-2017- MAR REGION: ALL
12.4	4. NORTH	HDALE N0.4 – OLYMPIA WAY		
	INBOUND	)		
		gin): Regina/Reservoir- Northdale Prim nation): Freedom Square Terminal No		
	ROUTE:			
	Regina, O	lympia, Deccan, Balhambra, Naidoo, C	hota Motala (Old Greytown), Bha	mbatha (Greytown), Church.
		ND igin): Freedom Square Terminal No2 – nation): Regina/Reservoir – Northdale		
		et, Langalibalele (Longmarket), Murphy alhambra, Deccan, Olympia, Regina, F		Chota Motala (Old Greytown),
	ALTERNA	ATIVE ROUTING		
	ОИТВОИ	ND		
	A Church, New Greytown, Old Greytown.			
	RESTRIC	TIONS		
	and in Oh	oading of passengers permitted along ( rtman Road from manning Avenue to E rs is not permitted.		
	Baijoo : Al Boshop: C Cora : Dec Daphine Deccan : C Dresda : M East: Chu East : Lon Failsworth Judith Khan : Lon Old Greyto Manning: E Marion Marina : M Minerva Mysore : C Naidoo : k Nerina Old Greyto Old Greyto Old Greyto	: Khan – Old Greytown Ilandale – Naidoo Church Loop ccan _ Lornelia Judith – Olympia Marion Olympia rch _Loop Igmarket _ Church		
12.5				

5. NORTHDALE NO.5 – NEWHOLME WAY



transport

Department: Transport **Province of KwaZulu-Natal**  GAZETTE

LGKZNG63-2017-MAR REGION: ALL

INBOUND From (Origin): Mars/Pluto (KPR0016) To (Destination): Freedom Square Terminal No2 –off Church (KPC0001)

ROUTE:

Mars, Bombay, Newholme, Balhambra, Naidoo, Chota Motala (Old Greytown), Church.

OUTBOUND: From (Origin): Freedom Square Terminal No2 – off Church (KPC0001) To (Destination): Mars/Pluto (KPX0016)

ROUTE:

Old Market, Langalibalele (Longmarket), Murph, Church, Bhambatha (Greytown), Chota Motala (Old Greytown), Nadioo, Balhambra, Newholme, Bombat, Bombay, Mars.

ALTERNATIVE ROUTINGS

OUTBOUND:

A Church, Greytown, Old Greytown.

RESTRICTIONS

Only off-loading of passengers permitted along Greytown Road from Mancherster Road to Old Greytown Road, and in Ohrtmann Road from Manning Avenue to Echo Road. Along this section of the route, the loading of passengers is not permitted.

Secondary Routes: Allandale ; Khan –Old Greytown Pluto : Mars - Taurus Baijoo : Allandale : Naidoo Bangalore : Balbambra - Stella Berea : Balhambra - Stella Bombay : Kingston – Newholme Boshof: Church - Loop Cyprus Deccan : Helena - Kingston East: Church -Loop East : Longmarket : Church Failworth Firwood : Cresta - Silver Helena : Deccan Silver Kanpur Khan : Allandale - Old Greytown Kingston Old Greytown: Manchester - Loop Maining: East -Orthmann Longmarket : Murphy - East Lucia : Martha - Bombay Lucknow Magpie Maining: East -Orthmann Mars Martha : Lucia - Tulshi Nusfairo Minerva: Martha - Martha Mysore : Old Greytown - Tulshi Naidoo : Khan - Old Greytown Newholme : Bombay Silver Old Greytown : Khan - Naidoo Old Geytown: Manchester - New Greytown Pansy Regina : Magpie - Mars



## transport

Department: Transport **Province of KwaZulu-Natal** 

Silver Stella Taurus Tulshi Valda GAZETTE LGKZNG63-2017-MAR

**REGION: ALL** 

Department:	<b>ZETTE</b>
Transport MAR	NG63-2017-
Province of KwaZulu-Natal REGIO	ON: ALL
12.6       6.NORTHDALE NO.6 - KHAN ROAD         11.8       From (Origin): Regina / Springvale -in Regina (KPR0030) To (Destination): Freedom Square Terminal No2-off Chrunch (KPC0001)         ROUTE:       Regina, Khan, Chota Motala (Old Greytown), Bhambatha (Greytown), Church OUTBOUND: Freedom Square Terminal No2 -off Chhurch (KPC0001) To (Destination): Mars/Pluto (KPR0016)         ROUTE:       Old Market, Langalibalele Longmarket), Murphy, Church, Bhambatha (Greytown), Chota Motala (Old Greytown), Khan, Regina         ALTRNATIVE ROUTINGS       OUTBOUND:         A Church, New Greytown, Road, Old Greytown.         RESTRICTIONS       Only off-loading of passengers permitted alond Greytown Road from Manchester Road to Old and in Ontmann Road from Manning Avenue to Echo Road. Along this section of the route, th passengers is not permitted.         Special Routes:       Agnes         Arkar       Aliandale - Old Greytown         Aurora       Baljoo: Allandale - Old Greytown         Boshop: Church - Loop       East: Longmarket - Church Failsworth         Firwood : Khan - Nehru       Khan - Nehru         Khan: Allandale - Old Greytown       Maining: East - Orthmann         Maitison: Hean Old Greytown       Newholme: Agnes - Tanjore         Old Greytown       Newholme: Agnes - Tanjore         Old Greytown       Newholme: Shan - Mattison         Naido       Spingvale : Khan - Mattison	d Greytown Road,

			<b>transport</b> Department: Transport <b>Province of KwaZulu-Natal</b>			GAZETTE LGKZNG63-2017- MAR REGION: ALL
1)	Applica	tion	Number: APP0086112		2)	Gazette Number: LGKZNG63-2017-MAR
3)	ID NO. 4	609 ition	S MKHIZE 125203087 : CLERMONT AND KWADABEKA TA SS.		4)	Applicant Address: 598 INKANYEZI ROAD CLERNAVILLE KWAZULU NATAL KWA-ZULU NATAL 3610
5)			ence Holder: NOT APPLICABLE APPLICABLE		6)	Existing Licence Holder Address: NOT APPLICABLE
7)	Type of	app	lication: NEW OPERATING LICENCE	Ξ ;	8)	Operating Licence Number: LKNKZN017978
9)	Vehicle	Тур	e: MINIBUS TAXI		10)	1 X 9-16 (SEATED) + 0 (STANDING)
11)	Region	DUF	RBAN WEST			
12.1	1 Route 2 A Kwa-Dabeka A to Durban From Kwa-dabeka A Taxi Rank, passing KK Hostel turn left into North Road, turn right into 3rd Avenue join Dinkelman Road, joining Otto Volek Road,join Stapleton Road, join M13, join N3 turn right into Western Freeway turn right into Grey Street turn left into West Street, turn left into Aliwal Street, turn left into Pine Street, turn right into Russel Street, turn left into Leopold Street, to City market, University Avenue turn right into Rank No. 231 Warwick Avenue and return with Warwick Avenue turn left into Cannongate Road along N3 off ramp and using th same route in the opposite direction and proceed to Kwa-Dabeka "A" Taxi Rank.					
12.2	Route 8 A Clermont to Durban and return From Clermont Taxi Rank turn right into Clermont Road, join Posselt Road,turn left into Otto Volek Road Join Stapleton Road, turn right into M13 join N3,Western Free Way, turn right into Grey Street,turn left into West Street,turn left into Aliwal Street,turn left into Pine Street,turn right into Russel Street, turn left into Leopold Street, join Market Street,University Avenue turn right into Rank No.231 Warwick Avenue and return with Warwick Avenue,turn left into Cannongate Road onto N3 off Ramp and use same route to Clermont Taxi Rank.					
12.3	Clerr From Cron Stree into I	Clermont to Pinetown and return From Clermont Taxi Rank turn right into Clermont Road join Posselt Road join Shepstone Road,turn right into Crompton Street,turn right into Union Lane, turn left into Glenugie Road join Moodie Street,turn right into Hill Street into Hill Street Taxi Rank ans return with Hill Street turn left into Moodie Street join Glenugie Road,turn right into Lauth Street,turn left into Crompton Street,turn left into shepstone Road join Posselt Road join Clermont Road				
12.4	turn right into North Road to Clermont Taxi Rank Route 10 A (i)Clermont to Westmead and return From Clermont Taxi Rank turn into Clermont Road join Posselt Road join Shepstone Road,turn right into Crompton Street,turn right into Laught Street,turn left into Glenugie Road,turn left into Old Main Road,join Richmond Road,turn right into Trafford Road join Goodwood Road,turn left into Mahogany Road a to a designated Taxi Stop and return along the same route to Clermont Taxi Rank. (ii) Clermont to Westmead/Metrofile and Return From Clermont Taxi Rank turn right into Clermont Road join Posselt Road join Shepstone Road,turn right into Crompton Street, turn right into Lauth Street,turn left into Glenugie Road,turn right into Old Main Road join Richmond Road,turn right into Trafford Road join Hillclimb Road to Monza to a designated Taxi Stop and return to Clermont Taxi Rank along the same route. (iii) Clermont to Westmead/bakery and return From Clermont Taxi Rank turn right into Clermont Road join Posselt Road Shepstone Road,turn right into Clermont Taxi Rank along the same route. (iii) Clermont to Westmead/bakery and return From Clermont Taxi Rank turn right into Clermont Road join Posselt Road Shepstone Road,turn right into Crompton Street,turn right into Lauth Street,turn left into Glenugie Road turn right into Old Main Road join Richmond Road,turn right into Lauth Street,turn left into Glenugie Road turn right into Old Main Road join Richmond Road,turn right into Alexander Road,turn left to Malcolm Road,turn right into Old Main Road join Richmond Road,turn right into Alexander Road to a designated Taxi Stop and return along the same route to Clermont Taxi Rank.					

		<b>transport</b> Department: Transport Province of KwaZulu-Natal		GAZETTE LGKZNG63-2017- MAR REGION: ALL
12.5	1).PASSE STOPS,W 2)ON THE ENTERING 3)ON THE 4)ENTRY PERMISS 5)WITHOU ROUTE,A PASSENG 6)AT RAN THE DEM. 7)RANK P MUNICIPA PROVINC 8)THE ALI HAS BEEI SHOULD I DUE TO I THE BOAI RETURNE 9)THE VE	ONS GENERAL CONDITIONS APPLIC NGERS MAY BE PICKED UP AND/OI HICH SHALL EXCLUDE BUS STOPS INBOUND TRIP TO DURBAN, NO PA G THE N3, UNTIL REACHING UNIVER TRIP TO MOLWENI WYEBANK, NO I OR RANKING ON PRIVATE PROPER ION OF THE LANDLORD, A COPY OF JT HAVING ENTERED INTO AN AGR S CONTEMPLATED BY SECTION 88 GERS ON SUCH AGREEMENT MUST KS, WHETHER ON-STREET OR OFF ARCATED AREA MAY OCCUPY THE ERMITS OR LETTERS OF AUTHORI AL AREAS, IN PARTICULAR MAJOR IAL DESTINATIONS. LOCATION OF ANY ROUTE OR POR N APPROVED AND ALLOCATED IN IT TRANSPIRE THAT THE ROUTE O T HAVING BEEN APPROVED BASED RD OR AS RESULT OF AN ERROR. II ED TO THE BOARD FOR CORRECTION HICLE MUST BE COVERED BY MOT INSURANCE.	R SET DOWN ONLY AT DESIGNATI SSENGERS MAY BE PICKED UPE RSITY AVENUE TAXI RANK NO.231 PASSENGERS MAY BE SET DOWN RTY IS NOT PERMITTED WITHOUT WHICH MUST BE SUPPLIED TO T EEMENT WITH OTHER OPERATOR (2) OF ACT 2000, THE PICKING UP BE SUPPLIED TO THE BOARD. STREET, ONLY THE TAXIS THAT (C RANK. EXCESS VEHICLES MUST TY MUST BE PRODUCED IN RESP TOWNS AND CITIES AND IN PARTI TION OF ROUTE IS SUBJECT TO T GOOD FAITH AND THAT SUCH RO R PORTION THERE OF WILL, OR H. ON INCORRECT OR FALSE INFOR N SUCH INSTANCE THE OPERATIN ON.	N ROUTE FROM I UNTIL REACHING M13. THE WRITTEN HE BOARD. RS ON A COMMON OR SETTING OF CAN BE ACCOMADATED IN HOLD ELSEWHERE. ECT OF ALL RANKS IN ICULAR INTER- THE CONDITION THAT IT UTE WILL BE INVALID AS CAUSED CONFLICT RMATION SUPPLIED TO NG LICENCE MUST BE
12.6	From Kwa Dinkelman left into Gl Street, turr	EKA A TO PINETOWN AND RETURN - Dabeka A Taxi Rank, passing KK Ho n Road, turn right into Shepstone road, enugie Road joining Moodie Street, turn n left into Moodie Street join Glenugie to Shepstone Road turn right into Dink	stel turn left into North Road, turn left turn right into Crompton Street, turn n left into Hill Street, into Hill Street T Road turn right into Lauth Street, turn	right into Union Lane, Turn axi Rank and return with Hill eleft into Crompton Street,
12.7	From Kwa join Dinkel turn left int Street, turn turn left int	A EKA D TO PINETOWN Dabeka, D Taxi Rank, passing Kwa- I man Road, turn right into Shepstone F to Glenugie Road join Moodie Street, t n left into Moodie Street join Glenugie to Shepstone Road, Turn right into Din o Kwa Dabeka "D" Taxi Rank.	Road, turn right into Črompton Street, urn right into Hill Street, into Hill Taxi road, turn right into Lauth Street, turn	turn right into Union Lane, Rank and return with Hill left into Crompton Street,
12.8	From Kwa join Dinkle right into O Russel Str 231 Warw	A EKA D TO DURBAN AND RETURN Dabeka D Taxi Rang, passing Kwa-D man Road, join Otto Volek Road, join Grey Street, turn left into West Street, t reet, turn left into Leopold Street, turn r ick Avenue and return with Warwick A same route in the opposite direction ar	Stapleton Road, turn left to M13, join urn left into Aliwal Street, turn left into ight into City Market, University Aven venue, turn left into Cannongate Roa	N3, Western Free Way, turn Pine Street, turn right into uue, turn right into Rank No. d along N3 Off Ramp and
12.9	From KK 1 join Staple left into We Leopold S Warwick A	A EL TO DURBAN AND RETURN Faxi Rank turn left into North Road, tur ton Road, turn right into M13 join N3, est Street, turn left into Ailwal Street, tu treet, to City Market, University Avenu venue turning left into Cannongate Ro Taxi Rank	turn right into Western Freeway, turn urn left into Pine Street, turn right into e, turn right into Rank No. 231/ Warw	right into Grey Street, turn Russel Street, turn left into ick Avenue and return with

	transport         Department:         Transport         Province of KwaZulu-Natal	GAZETTE LGKZNG63-2017- MAR REGION: ALL
12.10	ROUTE6 A KK HOSTEL TO PINETOWN From KK Rank turn left into North Road, turn right into 12th Street, join Dinkelman roa Road, turn right into Crompton Street, turn right into Union Lane, turn left into Glenug turn left into Hill Street into Hill Street Taxi Rank and return with Hill Street, turn left into Glenugie road, turn right into Lauth Street, turn left into Crompton Street, turn left into into Dinkelman road, turn right into 1st Avenue, turn left into North Road, turn right into	ie road, join Moodie Street, to Moodie Street, join Shepstone Road, turn right
12.11	ROUTE 7 A (i) KK HOSTEL TO WESTMEAD/ MOTALA FARM AND RETURN From KK Taxi Rank turn left into North Road, turn right into 12th Street, join Dinkelma Shepstone Road, turn left into Crompton Street, turn right into Lauth Street, turn left in into Old Main Road, Richmond Road, turn right into Trafford Street, join Goodwood R road to a designated taxi stop and return along the same route to KK Taxi Rank. (ii) KK TO WESTMEAD/ METROFILE AND RETURN From KK Taxi Rank turn left into North Road, turn right into 12th Street join Dinkelma Road, turn right into Shepstone Road, turn right into Crompton Street, turn right into L Glenugie Road, turn right into Old Main Road, Richmond Road, turn right into Trafford to Monza Road to a designated taxi stop, and return along the same route to KK Taxi (iii) KK TO WESTMEAD/BAKERY AND RETURN From KK Taxi Rank turn left into North Road, turn right into 3rd Avenue join Dinkelma	nto Glenugie Road, turn right load, turn left into Mahogany .aught Street, turn left into d Street join Hillclimb Road, Rank.
	Road, turn right into Shepstone Road, turn right into Crompton Street, turn right into L Glenugie Road, turn right into Old Main Road, Richmond Road, turn right into Alexan Malcom Road, turn right into Circuit Road, turn right into Clark Road, turn left unto Ale designated taxi stop, and return along the same route to KK Taxi Rank.	der Road, turn left into
12.12	ROUTE11.B DURBAN TO PINETOWN AND RETURN From Rank No. 231 taking Cannongate Road Off-Ramp, join N3, to join M13 to join L Cavershame turn left into Railway Street turn left into Hill Street and into Hill Street Ta same route in reverse	

			<b>transport</b> Department: Transport Province of KwaZulu-Natal			GAZETTE LGKZNG63-2017- MAR REGION: ALL
1)	Ар	plication N	lumber: APP0086116	2)	Gazette Number: LG	KZNG63-2017-MAR
3)	ID	NO. 75031	P MAJOLA 25411088 ESTCOURT DISTRICT TAXI ASSOCIATION	4)	Applicant Address: P O BOX 793 ESTCOURT KWAZULU-NATAL 3310	
5)			nce Holder: NOT APPLICABLE APPLICABLE	6)	Existing Licence Hol NOT APPLICABLE	der Address:
7)	Ту	pe of appli	cation: NEW OPERATING LICENCE	8)	Operating Licence N	umber: LKNKZN0126129
9)	Ve	hicle Type	: MINIBUS	10)	1 X 15 (SEATED) + 0	(STANDING)
11)	Re	gion: UTH	UKELA			
12.1		From appr Mahhashir and turn in Road, Con	2. TO ESCOURT oved Taxi Rank in Wembezi to approved Taxi ni, Khwezi, V. Q. Depo, Five Room, Nkwezela, to C Section loading and offloading turn right i nor Street and turn left into Alexandra Street in d route in reverse.	turn le nto P2	eft to Locksloy, Newland 29 Ntabamhlophe Road	ds, loading and offloading into Martin Road, Hellet
		32.1ALTEI	RNATIVE ROUTE			
			Ntabamhlophe Road, into Harry Miller Road, S ndra Street into Taxi Rank. Offloading, loading			
		SETTING	DOWN AND PICKING UP PASSENGERS:			
		Street inte 2.Narrowte 3.Masonite 4.Masonite	actory Road R103 into Connor Street into Alex o Taxi Rank. ex into Loskop Road; e into Broomcliffe Road; e into Bank Road; and nto Bank Road	kandra		

		transport Department: Transport Province of KwaZulu-Natal	GAZETTE LGKZNG63-2017- MAR REGION: ALL
12.2	CONDITI	ONS -	
	CONDITI	ONS/RESTRICTIONS	
		ngers may be picked up and / or set down only designated inks or Taxi Stops, which shall exclude Bus Stops.	
	Vereen Johann leaving	inbound trip to Durban, Pietermaritzburg, Empangeni, iging, Vryheid, Ladysmith, Qwaqwa, Newcastle, and esburg no passengers may be picked up enroute from the magisterial of Escourt until reaching the tion rank.	
		return trip to Dundee, no passengers may be set down aching the Magisterial District of Escourt.	
	the writ	r ranking on private property is not permitted without ten permission of the landlord, a copy of which must plied to the Board before uplifting the operating	
		t having entered into an agreement with the other rs on a common route, as contemplated by Section 88	
	passen	of Act 22 of 2000, picking up or setting down of gers on such route is not permitted. A copy of such ent must be supplied to the Board.	
	that car the rank	is, whether on-street or off-street, only the taxis to be accommodated in the demarcated area may occupy k, excess vehicles must hold elsewhere at designated arrears.	
	uplifting particul	ermits or letters of authority must be produced when , in respect of all ranks in Municipal arrears, in ar major towns and cities and in particular in of inter-provincial destinations.	
		hicle must be covered by motor vehicle insurance as personal liability insurance.	
	to the c faith an the rout to it hav informa error. In	ocation of any route or portion of he route is subject ondition that has been approved and allocated in good d such route will be invalid should it transpire that e or portion thereof will, or has caused conflict due ving been approved based on incorrect or false tion supplied to the Board, or as a result of an a such instance the operating licence must bereturned ioard for correction.	

		<b>transport</b> Department: Transport <b>Province of KwaZulu-Natal</b>		GAZETTE LGKZNG63-2017- MAR REGION: ALL
1)	Application I	Number: APP0086120	2)	Gazette Number: LGKZNG63-2017-MAR
3)	Applicant: C ID NO. 58060 Association: OWNERS AS	)65259082 CLERMONT AND KWADABEKA TAXI	4)	Applicant Address: 1255 23RD AVENUE CLERMONT KWA-ZULU NATAL 3602
5)	Existing Lice ID NO. NOT /	ence Holder: NOT APPLICABLE APPLICABLE	6)	Existing Licence Holder Address: NOT APPLICABLE
7)	Type of appl	ication: NEW OPERATING LICENCE	8)	Operating Licence Number: LKNKZN0117888
9)	Vehicle Type	e: MINIBUS TAXI	10)	1 X 9-16 (SEATED) + 0 (STANDING)
11)	Region: DUF	RBAN WEST		
12.1	CONDITION 1).PASSE STOPS,W 2)ON THE ENTERIN 3)ON THE 4)ENTRY PERMISS 5)WITHOU ROUTE,A PASSENC 6)AT RAN THE DEM 7)RANK F MUNICIP/ PROVINC 8)THE AL HAS BEE SHOULD DUE TO I THE BOA RETURNE 9)THE VE	/HICH SHALL EXCLUDE BUS STOPS. E INBOUND TRIP TO DURBAN,NO PASSENG G THE N3,UNTIL REACHING UNIVERSITY A E TRIP TO MOLWENI WYEBANK,NO PASSEN OR RANKING ON PRIVATE PROPERTY IS N HON OF THE LANDLORD,A COPY OF WHICH UT HAVING ENTERED INTO AN AGREEMEN S CONTEMPLATED BY SECTION 88(2) OF A GERS ON SUCH AGREEMENT MUST BE SUI IKS,WHETHER ON-STREET OR OFF-STREE IARCATED AREA MAY OCCUPY THE RANK. PERMITS OR LETTERS OF AUTHORITY MUS AL AREAS, IN PARTICULAR MAJOR TOWNS LAL DESTINATIONS. LOCATION OF ANY ROUTE OR PORTION O N APPROVED AND ALLOCATED IN GOOD F IT TRANSPIRE THAT THE ROUTE OR PORT T HAVING BEEN APPROVED BASED ON INC	GERS I VENU NGERS NOT PI H MUS H MUS T,ONI EXCE EXCE T,ONI EXCE T,	A ONLY AT DESIGNATED TAXI RANKS OR TAXI MAY BE PICKED UPEN ROUTE FROM JE TAXI RANK NO.231 S MAY BE SET DOWN UNTIL REACHING M13. DERMITTED WITHOUT THE WRITTEN ST BE SUPPLIED TO THE BOARD. TH OTHER OPERATORS ON A COMMON 000,THE PICKING UP OR SETTING OF D TO THE BOARD. LY THE TAXIS THAT CAN BE ACCOMADATED IN ESS VEHICLES MUST HOLD ELSEWHERE. PRODUCED IN RESPECT OF ALL RANKS IN CITIES AND IN PARTICULAR INTER- UTE IS SUBJECT TO THE CONDITION THAT IT I AND THAT SUCH ROUTE WILL BE INVALID THERE OF WILL,OR HAS CAUSED CONFLICT ECT OR FALSE INFORMATION SUPPLIED TO TANCE THE OPERATING LICENCE MUST BE
12.2	CHARTEF FROM CL	R SERVICE	CE OF	KZN ONLY.NO PICKING OR SETTING DOWN
12.3	KWA-DAE From Kwa Dinkelmar left into Gl Street, tur	BEKA A TO PINETOWN AND RETURN - Dabeka A Taxi Rank, passing KK Hostel turn n Road, turn right into Shepstone road, turn righ lenugie Road joining Moodie Street, turn left int n left into Moodie Street join Glenugie Road tur to Shepstone Road turn right into Dinkelman ro	ht into to Hill rn righ	nto North Road, turn left into 3rd Avenue, joining Crompton Street, turn right into Union Lane, Turn Street, into Hill Street Taxi Rank and return with Hill nt into Lauth Street, turn left into Crompton Street, rn left into North Road, and proceed to Kwa-Dabeka

	<b>transport</b> Department:         Transport         Province of KwaZulu-Natal	GAZETTE LGKZNG63-2017- MAR REGION: ALL
12.4	ROUTE 5A KK HOSTEL TO DURBAN AND RETURN From KK Taxi Rank turn left into North Road, turn right into 12th Street join Dinkelman join Stapleton Road, turn right into M13 join N3, turn right into Western Freeway, turn r left into West Street, turn left into Ailwal Street, turn left into Pine Street, turn right into Leopold Street, to City Market, University Avenue, turn right into Rank No. 231/ Warwi Warwick Avenue turning left into Cannongate Road along N3 Off Ramp and using the KK Hostel Taxi Rank	ight into Grey Street, turn Russel Street, turn left into ck Avenue and return with
12.5	ROUTE6 A KK HOSTEL TO PINETOWN From KK Rank turn left into North Road, turn right into 12th Street, join Dinkelman road Road, turn right into Crompton Street, turn right into Union Lane, turn left into Glenugie turn left into Hill Street into Hill Street Taxi Rank and return with Hill Street, turn left into Glenugie road, turn right into Lauth Street, turn left into Crompton Street, turn left into into Dinkelman road, turn right into 1st Avenue, turn left into North Road, turn right into	e road, join Moodie Street, o Moodie Street, join Shepstone Road, turn right

		5	<b>transport</b> Department: Transport Province of KwaZulu-Natal				GAZETTE LGKZNG63-2017- MAR REGION: ALL
1)	Applicatio	on N	Number: APP0086122		2)	Gazette Number: LGK	ZNG63-2017-MAR
3)	ID NO. 58	060 on:	N LUTHULI 65259082 CLERMONT AND KWADABEKA T S.	AXI	4)	Applicant Address: 1255 23RD AVENUE CLERNAVILLE KWA-ZULU NATAL 3602	
5)			nce Holder: NOT APPLICABLE APPLICABLE		6)	Existing Licence Hold NOT APPLICABLE	ler Address:
7)	Type of a	ppli	cation: NEW OPERATING LICENC	CE	8)	Operating Licence Nu	mber: LKNKZN0112629
9)	Vehicle T	ype	: MINIBUS TAXI		10)	1 X 9-16 (SEATED) + 0	) (STANDING)
			BAN WEST				
12.1	Kwa-D From k Dinkelr turn rig into Ru Warwio same r	abe (wa nan ht ii isse ck A oute	ka A to Durban -dabeka A Taxi Rank, passing KK H Road, joining Otto Volek Road,join nto Grey Street turn left into West S Street, turn left into Leopold Street venue and return with Warwick Ave e in the opposite direction and proce	Stapleton treet, turn le t, to City ma nue turn le	Road, eft into arket, ft into	join M13, join N3 turn rig Aliwal Street, turn left ir University Avenue turn ri Cannongate Road along	ght into Western Freeway, hto Pine Street, turn right ight into Rank No. 231
12.2	2 Route 8 A Clermont to Durban and return From Clermont Taxi Rank turn right into Clermont Road, join Posselt Road,turn left into Otto Volek Road Join Stapleton Road, turn right into M13 join N3,Western Free Way, turn right into Grey Street,turn left into West Street,turn left into Aliwal Street,turn left into Pine Street,turn right into Russel Street, turn left into Leopold Stree join Market Street,University Avenue turn right into Rank No.231 Warwick Avenue and return with Warwick Avenue,turn left into Cannongate Road onto N3 off Ramp and use same route to Clermont Taxi Rank.				et,turn left into West rn left into Leopold Street, return with Warwick		
12.3	3 Route 9 A Clermont to Pinetown and return From Clermont Taxi Rank turn right into Clermont Road join Posselt Road join Shepstone Road, turn right into Crompton Street, turn right into Union Lane, turn left into Glenugie Road join Moodie Street, turn right into Hill Street into Hill Street Taxi Rank ans return with Hill Street turn left into Moodie Street join Glenugie Road, turn right into Lauth Street, turn left into Crompton Street, turn left into shepstone Road join Posselt Road join Clermont Road turn right into North Road to Clermont Taxi Rank				eet,turn right into Hill in Glenugie Road,turn right		
12.4	(i)Clerr From C Cromp Richma Taxi St (ii) Clei From C Cromp Richma Clerma (iii) Clei From C Clerma Clerma (iii) Clei From C	non Cleri ton cond cond cond cleri ton Cleri ton Cleri ton Cleri ton Cleri Road	t to Westmead and return mont Taxi Rank turn into Clermont F Street,turn right into Laught Street,t Road,turn right into Trafford Road j and return along the same route to 0 nt to Westmead/Metrofile and Retur mont Taxi Rank turn right into Clerm Street, turn right into Lauth Street,tu Road,turn right into Lauth Street,tu Road,turn right into Trafford Road j Taxi Rank along the same route. ont to Westmead/bakery and return mont Taxi Rank turn right into Clerm Street,turn right into Lauth Street,tu Road,turn right into Lauth Street,tu Road,turn right into Alexander Road d,turn left into Alexander Road to a	urn left into oin Goodwo Clermont T nont Road j urn left into oin Hillclimi nont Road j rn left into d,turn left to	o Gleni ood R axi Ra oin Pc Gleni b Roa oin Pc Gleni o Malc	ugie Road,turn left into C oad,turn left into Mahoga nk. gie Road,turn right into C d to Monza to a designat esselt Road Shepstone R gie Road turn right into C olm Road,turn right into	Any Road a to a designated any Road a to a designated ne Road,turn right into Old Main Road join ted Taxi Stop and return to Road,turn right into Old Main Road join Circuit Road,turn right into

	<b>A</b> .			
		<b>transport</b> Department: Transport Province of KwaZulu-Natal		GAZETTE LGKZNG63-2017- MAR REGION: ALL
12.5	1).PASSE STOPS,W 2)ON THE ENTERING 3)ON THE 4)ENTRY PERMISS 5)WITHOU ROUTE,A PASSENG 6)AT RAN THE DEM. 7)RANK P MUNICIPA PROVINC 8)THE ALI HAS BEEI SHOULD I DUE TO I THE BOAI RETURNE 9)THE VE	(HICH SHALL EXCLUDE BUS STO E INBOUND TRIP TO DURBAN, NO G THE N3, UNTIL REACHING UNI E TRIP TO MOLWENI WYEBANK, OR RANKING ON PRIVATE PRO ION OF THE LANDLORD, A COPY JT HAVING ENTERED INTO AN A S CONTEMPLATED BY SECTION GERS ON SUCH AGREEMENT MI IKS, WHETHER ON-STREET OR O ARCATED AREA MAY OCCUPY PERMITS OR LETTERS OF AUTH AL AREAS, IN PARTICULAR MAJ CIAL DESTINATIONS. LOCATION OF ANY ROUTE OR F N APPROVED AND ALLOCATED IT TRANSPIRE THAT THE ROUT T HAVING BEEN APPROVED BA RD OR AS RESULT OF AN ERRO	D/OR SET DOWN ONLY AT DESIGNA OPS. D PASSENGERS MAY BE PICKED UP VERSITY AVENUE TAXI RANK NO.23 NO PASSENGERS MAY BE SET DOW PERTY IS NOT PERMITTED WITHOU ( OF WHICH MUST BE SUPPLIED TO AGREEMENT WITH OTHER OPERATO AGREEMENT WITH OTHER OPERATO AGREEMENT WITH OTHER OPERATO STREET, ONLY THE TAXIS THAT THE RANK. EXCESS VEHICLES MUS ORITY MUST BE PRODUCED IN RES OR TOWNS AND CITIES AND IN PAR PORTION OF ROUTE IS SUBJECT TO IN GOOD FAITH AND THAT SUCH RE E OR PORTION THERE OF WILL, OR I SED ON INCORRECT OR FALSE INFO OR. IN SUCH INSTANCE THE OPERAT	EN ROUTE FROM 11 IN UNTIL REACHING M13. T THE WRITTEN THE BOARD. DRS ON A COMMON P OR SETTING OF CAN BE ACCOMADATED IN T HOLD ELSEWHERE. PECT OF ALL RANKS IN TICULAR INTER- THE CONDITION THAT IT OUTE WILL BE INVALID HAS CAUSED CONFLICT DRMATION SUPPLIED TO ING LICENCE MUST BE
12.6	From Kwa Dinkelman left into Gl Street, tur	BEKA A TO PINETOWN AND RET - Dabeka A Taxi Rank, passing Kk n Road, turn right into Shepstone ro lenugie Road joining Moodie Stree n left into Moodie Street join Glenu to Shepstone Road turn right into I	URN (Hostel turn left into North Road, turn left oad, turn right into Crompton Street, turr t, turn left into Hill Street, into Hill Street gie Road turn right into Lauth Street, tur Dinkelman road turn left into North Road	n right into Union Lane, Turn Taxi Rank and return with Hill rn left into Crompton Street,
12.7	From Kwa join Dinkel turn left int Street, turn turn left int	BEKA D TO PINETOWN I Dabeka, D Taxi Rank, passing Kv Iman Road, turn right into Shepsto to Glenugie Road join Moodie Stre n left into Moodie Street join Glenu	va- Dabeka Clinic turn right into North R ne Road, turn right into Crompton Stree et, turn right into Hill Street, into Hill Tax gie road, turn right into Lauth Street, tur Dinkelman road, turn left into 1st avenu	t, turn right into Union Lane, ki Rank and return with Hill rn left into Crompton Street,
12.8	From Kwa join Dinkle right into C Russel Str 231 Warw	BEKA D TO DURBAN AND RETUF Dabeka D Taxi Rang, passing Kw eman Road, join Otto Volek Road, j Grey Street, turn left into West Stre reet, turn left into Leopold Street, tu rick Avenue and return with Warwic	RN va-Dabeka clinic turn right into North Ro oin Stapleton Road, turn left to M13, joi et, turn left into Aliwal Street, turn left in urn right into City Market, University Ave ck Avenue, turn left into Cannongate Ro n and proceed to Kwa Dabeka "D" Taxi	n N3, Western Free Way, turn to Pine Street, turn right into enue, turn right into Rank No. ad along N3 Off Ramp and
12.9	From KK 1 join Staple left into We Leopold S Warwick A	EL TO DURBAN AND RETURN Taxi Rank turn left into North Road eton Road, turn right into M13 join l est Street, turn left into Ailwal Stre treet, to City Market, University Av	, turn right into 12th Street join Dinkelma N3, turn right into Western Freeway, turi et, turn left into Pine Street, turn right int enue, turn right into Rank No. 231/ War e Road along N3 Off Ramp and using th	n right into Grey Street, turn to Russel Street, turn left into wick Avenue and return with

		<b>transport</b> Department: Transport Province of KwaZulu-Natal		GAZETTE LGKZNG63-2017- MAR REGION: ALL
12.10	From KK I Road, turn turn left in Glenugie	EL TO PINETOWN Rank turn left into North Road, t n right into Crompton Street, turn to Hill Street into Hill Street Tax road, turn right into Lauth Street	urn right into 12th Street, join Dinkelman ro n right into Union Lane, turn left into Glenu Rank and return with Hill Street, turn left , turn left into Crompton Street, turn left int enue, turn left into North Road, turn right in	gie road, join Moodie Street, into Moodie Street, join to Shepstone Road, turn right
12.11	From KK <sup>-</sup> Shepstone into Old M road to a c (ii) KK TO From KK <sup>-</sup> Road, turr Glenugie I to Monza (iii) KK TC From KK <sup>-</sup> Road, turr Glenugie I Malcom R	STEL TO WESTMEAD/ MOTAL Faxi Rank turn left into North Ro e Road, turn left into Crompton lain Road, Richmond Road, turn designated taxi stop and return WESTMEAD/ METROFILE AN Faxi Rank turn left into North Ro road, turn right into Old Main R Road to a designated taxi stop, WESTMEAD/BAKERY AND R Faxi Rank turn left into North Ro right into Shepstone Road, tur Road, turn right into Old Main R	ad, turn right into 12th Street, join Dinkelm Street, turn right into Lauth Street, turn left right into Trafford Street, join Goodwood along the same route to KK Taxi Rank. D RETURN ad, turn right into 12th Street join Dinkelm n right into Crompton Street, turn right into bod, Richmond Road, turn right into Traffo and return along the same route to KK Ta ETURN ad, turn right into 3rd Avenue join Dinkelm n right into Crompton Street, turn right into bod, Richmond Road, turn right into Alexa , turn right into Clark Road, turn left unto A	into Glenugie Road, turn right Road, turn left into Mahogany an Laught Street, turn left into rd Street join Hillclimb Road, xi Rank. han Laught Road, turn left into nder Road, turn left into

		5	<b>transport</b> Department: Transport Province of KwaZulu-Natal		GAZETTE LGKZNG63-2017- MAR REGION: ALL
1)	Applicat	ion	Number: APP0086123	2)	Gazette Number: LGKZNG63-2017-MAR
3)	ID NO. 5	8060 <b>tion</b>	N LUTHULI 065259082 : CLERMONT AND KWADABEKA TAXI SS.	4)	Applicant Address: 1255 23RD AVENUE CLERNAVILLE KWA-ZULU NATAL 3602
5)			ence Holder: NOT APPLICABLE APPLICABLE	6)	Existing Licence Holder Address: NOT APPLICABLE
7)	Type of	app	ication: NEW OPERATING LICENCE	8)	Operating Licence Number: LKNKZN0117882
9)			e: MINIBUS TAXI	10)	1 X 9-16 (SEATED) + 0 (STANDING)
11)			RBAN WEST		
12.1	1 Route 2 A Kwa-Dabeka A to Durban From Kwa-dabeka A Taxi Rank, passing KK Hostel turn left into North Road, turn right into 3rd Avenue join Dinkelman Road, joining Otto Volek Road, join Stapleton Road, join M13, join N3 turn right into Western Freeway, turn right into Grey Street turn left into West Street, turn left into Aliwal Street, turn left into Pine Street, turn right into Russel Street, turn left into Leopold Street, to City market, University Avenue turn right into Rank No. 231 Warwick Avenue and return with Warwick Avenue turn left into Cannongate Road along N3 off ramp and using th same route in the opposite direction and proceed to Kwa-Dabeka "A" Taxi Rank.				
12.2	2 Route 8 A Clermont to Durban and return From Clermont Taxi Rank turn right into Clermont Road, join Posselt Road,turn left into Otto Volek Road Join Stapleton Road, turn right into M13 join N3,Western Free Way, turn right into Grey Street,turn left into West Street,turn left into Aliwal Street,turn left into Pine Street,turn right into Russel Street, turn left into Leopold Street join Market Street,University Avenue turn right into Rank No.231 Warwick Avenue and return with Warwick Avenue,turn left into Cannongate Road onto N3 off Ramp and use same route to Clermont Taxi Rank.				r, turn right into Grey Street,turn left into West ight into Russel Street, turn left into Leopold Street, 31 Warwick Avenue and return with Warwick
12.3	<ul> <li>Route 9 A</li> <li>Clermont to Pinetown and return</li> <li>From Clermont Taxi Rank turn right into Clermont Road join Posselt Road join Shepstone Road,turn right into Crompton Street,turn right into Union Lane, turn left into Glenugie Road join Moodie Street,turn right into Hill Street into Hill Street Taxi Rank ans return with Hill Street turn left into Moodie Street join Glenugie Road,turn right into Lauth Street,turn left into Crompton Street,turn left into Crompton Street,turn left into Crompton Street,turn left into Street turn left into Street Join Glenugie Road, furn right into Lauth Street,turn left into Crompton Street,turn left into shepstone Road join Posselt Road join Clermont Roat turn right into North Road to Clermont Taxi Rank</li> </ul>				igie Road join Moodie Street,turn right into Hill left into Moodie Street join Glenugie Road,turn right
12.4	(i)Cle From Crom Richr Taxi S (ii) Cl From Crom Clern (iii) C From Crom Richr	rmol Clei pton nonc Stop ermo Clei pton nonc Clei pton clei pton nonc Roa	nt to Westmead and return mont Taxi Rank turn into Clermont Road join Street,turn right into Laught Street,turn left in Road,turn right into Trafford Road join Good and return along the same route to Clermont ont to Westmead/Metrofile and Return mont Taxi Rank turn right into Clermont Road Street, turn right into Lauth Street,turn left in Road,turn right into Trafford Road join Hillcli Taxi Rank along the same route. ont to Westmead/bakery and return mont Taxi Rank turn right into Clermont Road Street,turn right into Lauth Street,turn left at Road,turn right into Lauth Street,turn left Street,turn right into Lauth Street,turn left int Road,turn right into Lauth Street,turn left int Road,turn right into Alexander Road,turn left id,turn left into Alexander Road to a designate	nto Glen Iwood R Taxi Ra d join Po to Glenu mb Roa d join Po o Glenu t to Malo	nugie Road,turn left into Old Main Road,join Road,turn left into Mahogany Road a to a designated ank. osselt Road join Shepstone Road,turn right into ugie Road,turn right into Old Main Road join ad to Monza to a designated Taxi Stop and return to osselt Road Shepstone Road,turn right into

	<b>transport</b> Department:         Transport         Province of KwaZulu-Natal	GAZETTE LGKZNG63-2017- MAR REGION: ALL
12.5	Route 0 CONDITIONS GENERAL CONDITIONS APPLICABLE TO ALL ROUTES 1).PASSENGERS MAY BE PICKED UP AND/OR SET DOWN ONLY AT STOPS,WHICH SHALL EXCLUDE BUS STOPS. 2)ON THE INBOUND TRIP TO DURBAN,NO PASSENGERS MAY BE PI ENTERING THE N3,UNTIL REACHING UNIVERSITY AVENUE TAXI RA 3)ON THE TRIP TO MOLWENI WYEBANK,NO PASSENGERS MAY BE 4)ENTRY OR RANKING ON PRIVATE PROPERTY IS NOT PERMITTED PERMISSION OF THE LANDLORD,A COPY OF WHICH MUST BE SUPI 5)WITHOUT HAVING ENTERED INTO AN AGREEMENT WITH OTHER ROUTE,AS CONTEMPLATED BY SECTION 88(2) OF ACT 2000,THE PI PASSENGERS ON SUCH AGREEMENT MUST BE SUPPLIED TO THE 6)AT RANKS,WHETHER ON-STREET OR OFF-STREET,ONLY THE TA THE DEMARCATED AREA MAY OCCUPY THE RANK. EXCESS VEHIC 7)RANK PERMITS OR LETTERS OF AUTHORITY MUST BE PRODUCE MUNICIPAL AREAS, IN PARTICULAR MAJOR TOWNS AND CITIES AN PROVINCIAL DESTINATIONS. 8)THE ALLOCATION OF ANY ROUTE OR PORTION OF ROUTE IS SUE HAS BEEN APPROVED AND ALLOCATED IN GOOD FAITH AND THAT SHOULD IT TRANSPIRE THAT THE ROUTE OR PORTION THERE OF DUE TO IT HAVING BEEN APPROVED BASED ON INCORRECT OR FA THE BOARD OR AS RESULT OF AN ERROR.IN SUCH INSTANCE THE RETURNED TO THE BOARD FOR CORRECTION. 9)THE VEHICLE MUST BE COVERED BY MOTOR VEHICLE INSURANCE.	DESIGNATED TAXI RANKS OR TAXI ICKED UPEN ROUTE FROM INK NO.231 SET DOWN UNTIL REACHING M13. O WITHOUT THE WRITTEN PLIED TO THE BOARD. OPERATORS ON A COMMON ICKING UP OR SETTING OF BOARD. XIS THAT CAN BE ACCOMADATED IN CLES MUST HOLD ELSEWHERE. ED IN RESPECT OF ALL RANKS IN ID IN PARTICULAR INTER- BJECT TO THE CONDITION THAT IT T SUCH ROUTE WILL BE INVALID WILL,OR HAS CAUSED CONFLICT ALSE INFORMATION SUPPLIED TO E OPERATING LICENCE MUST BE
12.6	ROUTE 1A KWA-DABEKA A TO PINETOWN AND RETURN From Kwa- Dabeka A Taxi Rank, passing KK Hostel turn left into North Ro Dinkelman Road, turn right into Shepstone road, turn right into Crompton left into Glenugie Road joining Moodie Street, turn left into Hill Street, into Street, turn left into Moodie Street join Glenugie Road turn right into Lauth turn left into Shepstone Road turn right into Dinkelman road turn left into N "A" Taxi Rank	Street, turn right into Union Lane, Turn Hill Street Taxi Rank and return with Hill Street, turn left into Crompton Street,
12.7	ROUTE 3 A KWA-DABEKA D TO PINETOWN From Kwa Dabeka, D Taxi Rank, passing Kwa- Dabeka Clinic turn right into join Dinkelman Road, turn right into Shepstone Road, turn right into Crom turn left into Glenugie Road join Moodie Street, turn right into Hill Street, ir Street, turn left into Moodie Street join Glenugie road, turn right into Lauth turn left into Shepstone Road, Turn right into Dinkelman road, turn left into proceed to Kwa Dabeka "D" Taxi Rank.	pton Street, turn right into Union Lane, nto Hill Taxi Rank and return with Hill Street, turn left into Crompton Street,
12.8	ROUTE 4 A KWA-DABEKA D TO DURBAN AND RETURN From Kwa Dabeka D Taxi Rang, passing Kwa-Dabeka clinic turn right into join Dinkleman Road, join Otto Volek Road, join Stapleton Road, turn left right into Grey Street, turn left into West Street, turn left into Aliwal Street, Russel Street, turn left into Leopold Street, turn right into City Market, Univ 231 Warwick Avenue and return with Warwick Avenue, turn left into Cann- using the same route in the opposite direction and proceed to Kwa Dabek	to M13, join N3, Western Free Way, turn turn left into Pine Street, turn right into versity Avenue, turn right into Rank No. ongate Road along N3 Off Ramp and
12.9	ROUTE 5A KK HOSTEL TO DURBAN AND RETURN From KK Taxi Rank turn left into North Road, turn right into 12th Street joi join Stapleton Road, turn right into M13 join N3, turn right into Western Fre left into West Street, turn left into Ailwal Street, turn left into Pine Street, tu Leopold Street, to City Market, University Avenue, turn right into Rank No. Warwick Avenue turning left into Cannongate Road along N3 Off Ramp an KK Hostel Taxi Rank	eeway, turn right into Grey Street, turn urn right into Russel Street, turn left into . 231/ Warwick Avenue and return with

		<b>transport</b> Department: Transport Province of KwaZulu-Natal		GAZETTE LGKZNG63-2017- MAR REGION: ALL	
12.10	From KK I Road, turr turn left in Glenugie	EL TO PINETOWN Rank turn left into North Road, turn n right into Crompton Street, turn ri to Hill Street into Hill Street Taxi R road, turn right into Lauth Street, tu	n right into 12th Street, join Dinkelman ro ght into Union Lane, turn left into Glenu ank and return with Hill Street, turn left i urn left into Crompton Street, turn left into ue, turn left into North Road, turn right in	gie road, join Moodie Street, nto Moodie Street, join o Shepstone Road, turn right	
12.11	<ul> <li>12.11 ROUTE 7 A         <ul> <li>(i) KK HOSTEL TO WESTMEAD/ MOTALA FARM AND RETURN</li> <li>From KK Taxi Rank turn left into North Road, turn right into 12th Street, join Dinkelman Road, turn r</li> <li>Shepstone Road, turn left into Crompton Street, turn right into Lauth Street, turn left into Glenugie F</li> <li>into Old Main Road, Richmond Road, turn right into Trafford Street, join Goodwood Road, turn left i</li> <li>road to a designated taxi stop and return along the same route to KK Taxi Rank.</li> </ul> </li> </ul>				
	From KK Road, turr Glenugie	n right into Shepstone Road, turn r Road, turn right into Old Main Roa	RETURN I, turn right into 12th Street join Dinkelma ight into Crompton Street, turn right into d, Richmond Road, turn right into Traffor d return along the same route to KK Tax	Laught Street, turn left into rd Street join Hillclimb Road,	
	From KK Road, turr Glenugie Malcom R	n right into Shepstone Road, turn r Road, turn right into Old Main Roa	I, turn right into 3rd Avenue join Dinkelm ight into Crompton Street, turn right into d, Richmond Road, turn right into Alexar urn right into Clark Road, turn left unto A	Laught Road, turn left into nder Road, turn left into	

1) 3)	Ap ID I Ass	plicant: Cl NO. 58060 sociation:	CLERMONT AND KWADABEKA TAXI	2) 4)	LGKZNG6 MAR REGION: Gazette Number: LGKZNG63-20 Applicant Address: 1255 23RD AVENUE CLERNAVILLE	ALL
5)	Exi		S. <b>nce Holder</b> : NOT APPLICABLE PPLICABLE	6)	KWA-ZULU NATAL 3602 Existing Licence Holder Addres NOT APPLICABLE	ss:
7)			cation: NEW OPERATING LICENCE	8)	Operating Licence Number: LK	
9)				10)	1 X 9-16 (SEATED) + 0 (STANDI	NG)
11) 12.1		-	BAN WEST	_		
	1 Route 2 A Kwa-Dabeka A to Durban From Kwa-dabeka A Taxi Rank, passing KK Hostel turn left into North Road, turn right into 3rd Avenue join Dinkelman Road, joining Otto Volek Road, join Stapleton Road, join M13, join N3 turn right into Western Freeway, turn right into Grey Street turn left into West Street, turn left into Aliwal Street, turn left into Pine Street, turn right into Russel Street, turn left into Leopold Street, to City market, University Avenue turn right into Rank No. 231 Warwick Avenue and return with Warwick Avenue turn left into Cannongate Road along N3 off ramp and using the same route in the opposite direction and proceed to Kwa-Dabeka "A" Taxi Rank.				estern Freeway, treet, turn right ank No. 231	
12.2					into West Leopold Street, Warwick	
12.3	<ul> <li>Route 9 A</li> <li>Clermont to Pinetown and return</li> <li>From Clermont Taxi Rank turn right into Clermont Road join Posselt Road join Shepstone Road,turn right into Crompton Street,turn right into Union Lane, turn left into Glenugie Road join Moodie Street,turn right into Hill</li> <li>Street into Hill Street Taxi Rank ans return with Hill Street turn left into Moodie Street join Glenugie Road,turn right into Lauth Street,turn left into Crompton Street,turn left into Shepstone Road join Clermont Road turn right into North Road to Clermont Taxi Rank</li> </ul>				ght into Hill ie Road,turn right	
12.4		From Clerr Crompton Richmond Taxi Stop a (ii) Clermo From Clerr Crompton Richmond Clermont T (iii) Clermo From Clerr Crompton Richmond	t to Westmead and return nont Taxi Rank turn into Clermont Road join P Street,turn right into Laught Street,turn left into Road,turn right into Trafford Road join Goodw and return along the same route to Clermont T nt to Westmead/Metrofile and Return nont Taxi Rank turn right into Clermont Road j Street, turn right into Lauth Street,turn left into Road,turn right into Lauth Street,turn left into Road,turn right into Trafford Road join Hillclim 'axi Rank along the same route. int to Westmead/bakery and return nont Taxi Rank turn right into Clermont Road j Street,turn right into Lauth Street,turn left into Road,turn right into Lauth Street,turn left into Road,turn right into Lauth Street,turn left into Road,turn right into Alexander Road,turn left to t,turn left into Alexander Road to a designated	o Gleni ood R axi Ra join Pc Gleni b Roa join Pc Gleni goin Pc Gleni o Malc	ugie Road,turn left into Old Main R oad,turn left into Mahogany Road a ank. osselt Road join Shepstone Road,tu ugie Road,turn right into Old Main F d to Monza to a designated Taxi S osselt Road Shepstone Road,turn r gie Road turn right into Old Main R colm Road,turn right into Circuit Ro	oad,join a to a designated urn right into Road join top and return to right into toad join ad,turn right into

	<b>A</b> .			
		<b>transport</b> Department: Transport Province of KwaZulu-Natal		GAZETTE LGKZNG63-2017- MAR REGION: ALL
12.5	1).PASSE STOPS,W 2)ON THE ENTERING 3)ON THE 4)ENTRY PERMISS 5)WITHOU ROUTE,A PASSENG 6)AT RAN THE DEM. 7)RANK P MUNICIPA PROVINC 8)THE ALI HAS BEEI SHOULD I DUE TO I THE BOAI RETURNE 9)THE VE	(HICH SHALL EXCLUDE BUS STO E INBOUND TRIP TO DURBAN, NO G THE N3, UNTIL REACHING UNI E TRIP TO MOLWENI WYEBANK, OR RANKING ON PRIVATE PRO SION OF THE LANDLORD, A COPY UT HAVING ENTERED INTO AN A S CONTEMPLATED BY SECTION GERS ON SUCH AGREEMENT MI IKS, WHETHER ON-STREET OR O PARCATED AREA MAY OCCUPY PERMITS OR LETTERS OF AUTH AL AREAS, IN PARTICULAR MAJ CIAL DESTINATIONS. LOCATION OF AND ALLOCATED IT TRANSPIRE THAT THE ROUT T HAVING BEEN APPROVED BA RD OR AS RESULT OF AN ERRO ED TO THE BOARD FOR CORRE	D/OR SET DOWN ONLY AT DESIGNA OPS. D PASSENGERS MAY BE PICKED UP VERSITY AVENUE TAXI RANK NO.23 NO PASSENGERS MAY BE SET DOW PERTY IS NOT PERMITTED WITHOU ( OF WHICH MUST BE SUPPLIED TO AGREEMENT WITH OTHER OPERAT( 188(2) OF ACT 2000, THE PICKING UF JST BE SUPPLIED TO THE BOARD. DFF-STREET, ONLY THE TAXIS THAT THE RANK. EXCESS VEHICLES MUS ORITY MUST BE PRODUCED IN RES OR TOWNS AND CITIES AND IN PAR PORTION OF ROUTE IS SUBJECT TO IN GOOD FAITH AND THAT SUCH R E OR PORTION THERE OF WILL, OR I SED ON INCORRECT OR FALSE INFO OR. IN SUCH INSTANCE THE OPERAT	EN ROUTE FROM 11 IN UNTIL REACHING M13. T THE WRITTEN THE BOARD. DRS ON A COMMON P OR SETTING OF CAN BE ACCOMADATED IN T HOLD ELSEWHERE. PECT OF ALL RANKS IN TICULAR INTER- THE CONDITION THAT IT OUTE WILL BE INVALID HAS CAUSED CONFLICT DRMATION SUPPLIED TO ING LICENCE MUST BE
12.6	From Kwa Dinkelman left into Gl Street, tur	BEKA A TO PINETOWN AND RET a- Dabeka A Taxi Rank, passing Kk n Road, turn right into Shepstone ro lenugie Road joining Moodie Stree n left into Moodie Street join Glenu to Shepstone Road turn right into I	URN (Hostel turn left into North Road, turn le bad, turn right into Crompton Street, turn t, turn left into Hill Street, into Hill Street gie Road turn right into Lauth Street, tu Dinkelman road turn left into North Road	n right into Union Lane, Turn Taxi Rank and return with Hill rn left into Crompton Street,
12.7	From Kwa join Dinkel turn left int Street, turn turn left int	BEKA D TO PINETOWN a Dabeka, D Taxi Rank, passing Kv Iman Road, turn right into Shepsto to Glenugie Road join Moodie Stre n left into Moodie Street join Glenu	va- Dabeka Clinic turn right into North R ne Road, turn right into Crompton Stree et, turn right into Hill Street, into Hill Tax gie road, turn right into Lauth Street, tur Dinkelman road, turn left into 1st avenu	t, turn right into Union Lane, ki Rank and return with Hill rn left into Crompton Street,
12.8	From Kwa join Dinkle right into C Russel Str 231 Warw	BEKA D TO DURBAN AND RETUF a Dabeka D Taxi Rang, passing Kw eman Road, join Otto Volek Road, j Grey Street, turn left into West Stre reet, turn left into Leopold Street, tu rick Avenue and return with Warwic	RN a-Dabeka clinic turn right into North Ro oin Stapleton Road, turn left to M13, joi et, turn left into Aliwal Street, turn left in ırn right into City Market, University Ave k Avenue, turn left into Cannongate Ro n and proceed to Kwa Dabeka "D" Taxi	n N3, Western Free Way, turn to Pine Street, turn right into enue, turn right into Rank No. ad along N3 Off Ramp and
12.9	From KK 1 join Staple left into We Leopold S Warwick A	EL TO DURBAN AND RETURN Taxi Rank turn left into North Road eton Road, turn right into M13 join l 'est Street, turn left into Ailwal Stree treet, to City Market, University Av	, turn right into 12th Street join Dinkelm N3, turn right into Western Freeway, tur et, turn left into Pine Street, turn right int enue, turn right into Rank No. 231/ War e Road along N3 Off Ramp and using th	n right into Grey Street, turn to Russel Street, turn left into wick Avenue and return with

		<b>transport</b> Department: Transport Province of KwaZulu-Natal		GAZETTE LGKZNG63-2017- MAR REGION: ALL
12.10	From KK I Road, turn turn left in Glenugie	EL TO PINETOWN Rank turn left into North Road, turn right i right into Crompton Street, turn right into to Hill Street into Hill Street Taxi Rank an oad, turn right into Lauth Street, turn left	Union Lane, turn left into Glenugi d return with Hill Street, turn left into into Crompton Street, turn left into	e road, join Moodie Street, to Moodie Street, join Shepstone Road, turn right
12.11	<ul> <li>into Dinkelman road, turn right into 1st Avenue, turn left into North Road, turn right into and into KK T</li> <li>ROUTE 7 A         <ul> <li>(i) KK HOSTEL TO WESTMEAD/ MOTALA FARM AND RETURN</li> <li>From KK Taxi Rank turn left into North Road, turn right into 12th Street, join Dinkelman Road, turn rig Shepstone Road, turn left into Crompton Street, turn right into Lauth Street, turn left into Glenugie Ro into Old Main Road, Richmond Road, turn right into Trafford Street, join Goodwood Road, turn left int road to a designated taxi stop and return along the same route to KK Taxi Rank.</li> <li>(ii) KK TO WESTMEAD/ METROFILE AND RETURN From KK Taxi Rank turn left into North Road, turn right into 12th Street join Dinkelman Road, turn right into Shepstone Road, turn right into 12th Street join Dinkelman Road, turn right into Shepstone Road, turn right into Crompton Street, turn right into Laught Street, tu Glenugie Road, turn right into Old Main Road, Richmond Road, turn right into Trafford Street join Hille to Monza Road to a designated taxi stop, and return along the same route to KK Taxi Rank.</li> <li>(iii) KK TO WESTMEAD/BAKERY AND RETURN</li> <li>From KK Taxi Rank turn left into North Road, turn right into 3rd Avenue join Dinkelman Road, turn right into Shepstone Road, turn right into 3rd Avenue join Dinkelman Road, turn right into Shepstone Road, turn right into Crompton Street, turn right into Laught Road, tur Glenugie Road, turn right into Old Main Road, Richmond Road, turn right into Alexander Road, tur Glenugie Road, turn right into Circuit Road, turn right into Clark Road, turn left unto Alexander Road to designated taxi stop, and return along the same route to KK Taxi Rank.</li> </ul> </li> </ul>		nto Glenugie Road, turn right oad, turn left into Mahogany n .aught Street, turn left into d Street join Hillclimb Road, Rank. n .aught Road, turn left into der Road, turn left into	

		transport			GAZETTE	
2		Department: Transport			LGKZNG63-2017- MAR	
	Statistical Statist	Province of KwaZulu-Natal			REGION: ALL	
1)	Application I	Number: APP0086171	2)	Gazette Number: LGK	ZNG63-2017-MAR	
3)	Applicant: M ID NO. 67070 Association:		4)	Applicant Address: P.O. BOX 14802 SWAYIMANE WARTBURG KWA-ZULU NATAL 3233		
5)	Existing Lice ID NO. NOT A	ence Holder: NOT APPLICABLE APPLICABLE	6)	Existing Licence Hold NOT APPLICABLE	der Address:	
7)	Type of appl	ication: NEW OPERATING LICENCE	8)	Operating Licence Nu	umber: LKNKZN0111307	
9)	Vehicle Type	: MINIBUS	10)	1 X 12 (SEATED) + 0 (	STANDING)	
11)	Region: UMC	GUNGUNDLOVU				
12.1	SWAYIMA	ANE TAXI ASSOCIATION				
	APPROVE	ED ROUTES				
	Route 1:-					
	SWAYIMA	ANE TO PIETERMARITZBURG				
	Outbound	route:-				
	From approved taxi rank at Swayimane into P423, left into R614, left into R33 into Greytown Rd, into Church Street, turn right into Retief St, right into Berg St to Church St Rank No.5.					
	Inbound ro	Inbound route:-				
		From Church St Rank No 5 into East St, into Church St, into Greytown Rd, into R33 right into R614 into P423 to approved taxi rank at Swayimane.				
12.2	Route 2:-					
	SWAYIMA	NE TO DURBAN VIA HAMMERSDALE AND	PINET	OWN		
	Outbound	Route:-				
	Rd to appr to R 103 ri right into H PINETOW	From approved taxi rank at Swayimane, left into P423 left into Nagel Dam Rd (MR1-3), right into R 103 into Kelly Rd to approved taxi rank at Hammersdale drop off passengers. NO PICKING UP AT HAMMERSDALE Return to R 103 right onto N3, left at M13 take Pinetown / Westmead off ramp, left into Old Main Rd, right into Moodie St, right into Hill St, left into Link Rd to approved taxi rank at Pinetown. Drop off only NO PICKING UP AT PINETOWN. Into Chapel St, right into Crompton St, left into M13, into N3, left into M4, right into Market Rd, right into University Ave, right into Lancers Rd to approved rank in Durban, Lancers Rd Rank.				
	Inbound R	Inbound Route:-				
	into R 103	From Lancers Rd Rank Durban, left into Warwick Ave, left onto N3 northbound, take Cato Ridge off ramp, right into R 103, left into Nagel Dam Rd, right into P423 to approved taxi rank in Swayimane. Drop off on roads D1017, D457, D 1019 and D1013 in Swayimane permitted.				
	Alternative	Alternative inbound route:-				
	From Lancers Rd Rank Durban, left into Warwick Ave into N3 northbound, take off ramp at Greytown Rd Pietermaritzburg into R33 right into R614 right into Windyhill Rd left into D599 to approved taxi rank at Swayimane.					

		<b>transport</b> Department: Transport Province of KwaZulu-Natal		GAZETTE LGKZNG63-2017- MAR REGION: ALL
12.3	Route 3:-			
	WARTBU	RG TO DALTON		
	Outbound	route:-		
From approved taxi rank in Wartburg into Mill Rd, right into R 6 Dalton to approved taxi rank at Dalton.			o Mill Rd, right into R 614, left into D68	31 into Noodsburg Rd left into
	Inbound ro	oute:-		
	From appr Wartburg.	oved taxi rank at Dalton, into t	Noodsburg Rd into D681into R614 into	) Mill Rd to approved taxi rank at
12.4	Route 4:-			
	WARTBU	RG TO GREYTOWN		
	Outbound route:-			
	From approved taxi rank in Wartburg into Mill Rd, right into R614, right into Noodsburg Rd, left into Khaman right into R33, right onto Sergeant St, to approved taxi rank in Greytown.			
	Inbound ro	oute:-		
	From approved taxi rank in Greytown, into Sergeant St into R 33 into Khamanzi Rd, into Noodsburg Rd, into D681, into R614, into Mill Rd to approved taxi rank in Wartburg.			
12.5	Route 5:-			
	WARTBU	RG TO NEW HANOVER		
	Outbound	route:-		
		roved taxi rank at Wartburg inte taxi rank at New Hanover.	o Mill Rd, left into R 614, right into Sch	rroeder's Rd, left into R 33 left to
	Inbound ro	oute:-		
	From appr rank at Wa		r into R 33 into Schroeder Rd into R 6	14, into Mill Rd to approved taxi



## transport

Department: Transport **Province of KwaZulu-Natal** 



**REGION: ALL** 

12.6 Route 6:-

WARTBURG TO PIETERMARITZBURG

Outbound route:-

From approved taxi rank at Wartburg into Mill Rd, left into R614, left into R33 into Old Greytown Rd, into Church St, left into Market St Rank drop off at Market Rank, left into Long Market St, left into Retief St, right into Berg St to Church St Rank No 5 below East St.

Inbound route:-

From Church St Rank no 5 into East St, into Church St, into Greytown Rd, into R33 right into R614 to approved taxi rank at Wartburg.

		<b>transport</b> Department: Transport Province of KwaZulu-Natal			GAZETTE LGKZNG63-2017- MAR REGION: ALL	
1)	Application	Number: APP0086239	2)	Gazette Number: LG	KZNG63-2017-MAR	
3)	Applicant: J ID NO. 5612	M MYEZA 125547080 : KWAMAKHUTHA UTD TAXI OWNERS	4)	Applicant Address: 1362 KWA-MAKHUTH P O AMANZIMTOTI KWA-ZULU NATAL 4126	łA	
5)		ence Holder: NOT APPLICABLE APPLICABLE	6)	Existing Licence Ho NOT APPLICABLE	der Address:	
7)	Type of app	lication: NEW OPERATING LICENCE	8)	Operating Licence N	umber: LKNKZN0129453	
9)	Vehicle Typ	e: MINIBUS TAXI	10)	1 X 9-16 (SEATED) +	0 (STANDING)	
11)	Region: NIN	GIZMU 1				
12.2	1. From K 9,10,11 tu Kwamakh 19,20,21, Kusakusa Old Main same rou	KHUTHA UNITED TAXI OWNERS ASSOCIATI Kwamakhutha Taxi Rank Mthambo Road passii urn left to Kwamakhutha Comprehensive High S hutha Comprehensive High School passing Kw 22,23 passing Gospel Church turn right using S a Primary School, Zuzumqhuele High School, p Road, left into Pardy Road and proceed to the te in reverse.	ng Kwa School amakh Sompu bassing Taxi F	passing Sifiso Superm utha Sports Ground pro kane Road to Tioxide, I Ekuhlengi Hospital, Or ank in Pardy Road, Isip	arket to Kwamakhutha to oceed to section Ezimbokodweni passing ient Primary School left into bingo, and return along the	
12.2	M35, pas	2. From Wade Road Ezimangweni turn right to Adams Road straight to Woodhouse Supermarket then turn right M35, passing Kwamakhutha Cemetery, Kwambonwa, Tioxide, Ekhlengeni Hospital, Orient Primary School in Lotus Park straight to Isipingo Pardy Road Taxi Rank direct and return.				
12.3	Amanzim	3. From Kwamakhutha Taxi Rank, Mthambo Road to Kwashabalala using Old Main Road (M35), turn to Amanzimtoti Road turn left to M37 proceed to Moss Kolnick Road turn left to Lavender Gate Drive to Industrial Park Aunde Factory and return along the same route in reverse.				
12.4	FROM A COLLEG RIGHT, F LEFT TO THE BRIU KINGSW TAXI RAI FROM AI LEFT INT ONLY) B. INTO ALI STREET,	I.A. FROM KWAMAKHUTHA TO DURBAN VI REGISTERED TAXI RANK IN KWAMAKHUTH E ON THE LEFT, PASS KWAMAKHUTHA CLI PASS KWAMAKHUTHA SERVICE STATION O JOIN M37 PASS SOUTHGATE INDUSTRIAL GDE PASS MOSSKOLNIK ON RAMP TURN L AY HOSPITAL) TURN LEFT IN TO OPPENHE NK IN ABOURTOWN. BOURTOWN MALL TURN LEFT INTO ABOUF TO M4 FREEWAYNORTH BOUND, PROCEED ACK TO FREEWAY, TURN LEFT INTO ABOUF CE STREET, RIGHT INTO GREY STREET, R LEFT INTO ALEXANDRA STREET, AND PRO HE SAME ROUTE. ED	IA TUF NICON IN THE AREA EFT T IMER ROAI AND RE ROAI IGHT I	RN RIGHT INTO M14N, THE RIGHT, PASS K ELEFT, TURN RIGHT I PROCEED TO CROSS O JOIN KINGSWAY RC ROAD AND PROCEED D, TURN RIGHT INTO TURN LEFT INTO JAC AD, RIGHT INTO WAR NTO SMITH STREET,	WASHABALALA ON THE NTO MASON ROADTURN 5 THE FREEWAY OVER DAD (PROCEED TO PASS 0 STRAIGHT IN TO THE DICKENS ROAD, TURN OBS OFF RAMP (DROP WICK AVENUE, RIGHT RIGHT INTO RUSSEL	

	transport         Department:         Transport         Province of KwaZulu-Natal	GAZETTE LGKZNG63-2017- MAR REGION: ALL
12.5	ROUTE 2.A. FROM KWAMAKHUTHA TO ISIPINGO VIA ARBOURTOWN FROM AN APPROVED TAXI RANK IN KWAMAKHUTHA TURN RIGHT INTO M14N ON THE LEFT PASS KWAMAKHUTHA CLINIC ON THE RIGHT, PASS KWASHAB. SOMPUKANE ROAD, PASS KWAMAKHUTHA SERVICE STATION ON THE RIGHT THE FULL GOSPEL CHURCH (KWAMAKHUTHA SERVICE STATION ON THE RIGHT), PI PASSING ZUZUMQHELE HIGH SCHOOL ON THE LEFT JOIN M37, TURN RIGHT KYNOCHROAD, PASS SIYADUMA DEPOT ON THE RIGHT, TURN LEFT INTO DI INTO OPPENHEIMER, PASS EZIMBOKODWENI RAILWAY STATION, TURN RIGH AND PROCEED TO TAXI RANK IN ARBOUR TOWN. FROM ARBOUR TOWN TAX ROAD TO JOIN OPPENHEIMER ROAD, PASS CHICKEN LICKEN ON THE RIGHT (GRANTS), ON THE LEFT, CROSS OVER THE FREEWAY, TURN LEFT INTO KIN TO PROSPECTOON ROAD, PASS DEPT OF HOME AFFAIRS ON THE LEFT, PAS LEFT, TURN INTO ISIPINGO OLD MAIN ROAD, TURN RIGHT TO PARDY ROAD I RANK NO:610. AND RETURN USING THE SAME ROUTE. NO PICKING UP OF P/ PROSPECTON ROAD AND PARDY ROAD ON THE ROUTE TO ISIPINGO. APPROVED	ALALA, TURN LEFT INTO T, TURN RIGHT NEXT TO ROCEED STRAIGHT TILL INTO PARKS BRIDGE INTO CKEN ROAD, TURN RIGHT HT INTO ARBOUR ROAD, KI RANK CROSS ARBOUR , PASS SHELL GARAGE GS WAY ROAD, PROCEED SS TRADE CENTRE ON THE NTO KWAMAKHUTHA TAXI
12.6	ROUTE 3.A. FROM ARBOURTOWN TO KWA MAKHUTHA FROM APPROVED TAXI IN ARBOURTOWN TURN RIGHT INTO M37 PASSING A STRAIGHT, PASS WOODHOUSE USING M37 PROCEED STRAIGHT AND TURN M37 KWAMAKHUTHA TURN LEFT TO MAIN ROAD AND PROCEED TO KWA MA DIRECT AND RETURN USING THE SAME ROUTE. APPROVED	TO P14, THEN RIGHT INTO
12.7	ROUTE 4.A. FROM KWAMAKHUTHA TO ATHLONE PARK VIA ARBOURTOWN FROM A REGISTERED TAXI RANK IN KWAMAKHUTHA TURN LEFT INTO M14S, PROCEED STRAIGHT PASS WOODHOUSE GARAGE, PASS THE SOUTH GATE RIGHT HAND SIDE, TURN LEFT TO CROSS OVER THE FREEWAY AND TURN L ROAD, PASSKINGSWAY HOSPITAL ON THE LEFT. TURN LEFT INTO KING ROA WARNER ROAD, TO ATHLONE PARK CENTRE IN RANK 66.	INDUSTRIAL AREA ON THE EFT INTO KINGSWAY
	FROM ATHLONE PARK CENTRE RANK 66, TURN LEFT INTO LINXOUT ROAD, T ROAD, CROSS OVER THE FREEWAY, TURN RIGHT INTO ABOUR ROAD AND P ARBOUTOWN, TURN TO KWAMAKHUTHA USING THE SAME ROUTE APPROVED	
	CONDITIONS: THE APPLICANTS ARE ALLOWED TO RANK/PARK VEHICLES ACCORDING TO ALLOCATED BY ARBOURTOWN MALL.	THE NUMBER OF BAYS

			<b>transport</b> Department: Transport Province of KwaZulu-Natal		GAZETTE LGKZNG63-2017- MAR REGION: ALL
1)	Ар	plication N	Number: APP0086270	2)	Gazette Number: LGKZNG63-2017-MAR
3)	ID As	NO. 68082	GLUCKSTADT TAXI OWNERS	4)	Applicant Address: P O BOX 4030 VRYHIED KWAZULU-NATAL 3100
5)			ence Holder: NOT APPLICABLE APPLICABLE	6)	Existing Licence Holder Address: NOT APPLICABLE
7)	Ту	pe of appli	ication: NEW OPERATING LICENCE	8)	Operating Licence Number: LKNKZN0129568
9)	Ve	hicle Type	: MINIBUS	10)	1 X 15 (SEATED) + 0 (STANDING)
11)	) Region: ZULULAND				
12.1	<ol> <li>Route 1 Gluckstadt Start Point From GluckstadtArea Bethel Mission, along unnamed road, Ntabankulu to join P219 pass Gluckstadt store to join R34 and turn right to pass Lenjane and Shoba and proceed to East Street and turn right into Church Street, turn left into Plaza Taxi Rank and return along the same route to Gluckstadt.</li> </ol>				
12.2	Route 2 Nhlopheni Start Point From eNhlopheni area along unnamed road passing eDiphini, KwaMlambo, Zwelisha and Witpos and return to eNhlopheni Road, go straight to join R34 to turn left and go straight pass White Mfolozi Garage, and proceed to Gluckstadt and alight only, and at Lenjane and proceed straight to join East Street and Church Street, turn right go 1/4 km, turn left to Plaza Taxi Rank and return with the same road to Nhlopheni.				
12.3		From Swa			o join R34 and turn right and proceed at Lenjane ki Rank and return with the same road to Swart
12.4		From Mpe to join R34			right into P220 road, to Msagweni Store, turn left o 1/4km, turn left to PLaza Taxi Rank and return
12.5	5 Route 5 Duvela Start Point From Duvela along P487 and pass Warmbaths, Swart Mfolozi to join P219 to Gluckstadt and join R34 and turn right and pass Lenjane and Shoba to join East Street turn right go 1/4km, turn right to Plaza Taxi Rank and return with the same road to Duvel				
12.6	Route 6 Ogedleni Start Point From Ogedleni along D1719 to Tholwethu, Stetena, M'shayazate, eHkabatini, join P704 to P244/1, turn right pass Twasana Hospital, Nhlazatshe Store, to join R34 and turn right pass White Umfolozi Garage, Gluckstadt, Lenjane to join East Street turn right 1/4km, turn left to Plaza Taxi Rank and return with the same road to Ogedleni.				
12.7	7 Route 7 Dlebe Start Point From Dlebe and join D1718 straight to P704 and proceed to P244/1, turn right to pass Thwasana Hospital, Nhlazatshe Store and proceed to join R34 and turn right pass White Umfolozi Garage, Gluckstadt, Lenjane to join East Street to Church Street turn right 1/4km, turn left to PLaza Taxi Rank and return with the same road to Dlebe				
12.8		From Gwe	et and join Church Street, turn right 1/4 km, turr		ceed along D304, D37, D42, P14-4 to D34-3 to join o PLaza Taxi Rank and return with the same road

K		transport		
Ó		transport Department:		GAZETTE LGKZNG63-2017-
4		Transport Province of KwaZulu-Natal		MAR
1)	Application	Number: APP0085469	2)	REGION: ALL Gazette Number: LGKZNG63-2017-MAR
3)	Applicant: A ID NO. 64060	NGCONGO )85304080 VULAMEHLO TAXI OWNERS	2) 4)	Applicant Address: PO BOX 549 UMZINTO KWA-ZULU NATAL 4200
5)	Existing Lice ID NO. NOT	ence Holder: NOT APPLICABLE APPLICABLE	6)	Existing Licence Holder Address: NOT APPLICABLE
7)	Type of appl	ication: NEW OPERATING LICENCE	8)	Operating Licence Number: LGKZN1003000014
9)	Vehicle Type	: MINIBUS	10)	1 X 15 (SEATED) + 0 (STANDING)
,	Region: UGL			
12.1	TSHEKON	MBE DUDUDU TO UMZINTO		
	FROM PICK-UP POINTS IN SETTLEMENTS SUCH AS ESIKEBHENI, QIKO, LEMBE, MANDLAKAPHELI, ETC, THEN TRAVEL ALONG MARKED AND UNMARKED ROADS SUCH AS D1109, D1068, D1069, ETC, PROCEED ALONG ROAD NUMBER P77 AND PICK-UP PASSENGERS AT EMSAHWENI TAXI RANK THEN DRIVE ALONG ROAD NUMBER P77/0 AND JOIN ROAD NUMBER P197/3 WHICH LEADS TO AMANDAWE JUCTION TAXI RANK AT THE CORNER PF P197/3 AND P188 THEN SET DOWN PASSENGERS OF DERPARTING TO UMZINTO. DRIVE ALONG P197 /3 BECOMING MAIN ROAD IN UMZINTO AND TURN RIGHT INTO ROAD NUMBER R16 AND DRIVE BACK USING MAIN ROAD AND THEN RIGHT INTO THE TAXI RANK IN UMZINTO.			
	REVERSE	E ROUTE.		
		IZINTO TAXI RANK TURN RIGHT INTO MAII ACKWARDS USING THE SAME FORWARD F		AD BECOMING ROAD NUMBER P197 /3 THEN E.
12.2	TURN RIG RANK IN REVERSE FOR PUR PROCEEI AIRTH ST ROUTE IN POINT IN INTO PAR	GHT INTO R102 SCOTTBURGH DIRECTION SCOTTBURGH. E ROUTE: POSE OF SETTING DOWN PASSENGERS N D ALONG AIRTH STREET TOWARDS SCOT REET AND DRIVE STRAIGHT THEN TURN N REVERSE, AS STATED ABOVE IN 12. THE AMANDAWE JUNCTION. TO PARK RYNE, F	THEN WHOS T STR LEFT I E DIRE PROCE	ON TAXI RANK PROCEED ALONG R102/ P188 I LEFT AIRTH STREET THEN PARK IN THE TAXI BE DESTINATION POINTS IS PARK RYNE, REET TRAFFIC CIRCLE THEN DRIVE BACK INTO INTO R102 AND FOLLOW THE SAME FORWARS ECTION WILL LEAD BACK TO THE STARTING EED LEFT ALONG R102 AND DRIVE STRAIGHT AFTER SETTING DOWN PASSENGERS USING
12.3	AMAHLOI	NGWA TO SCOTTBURGH		
12.4	TO THE M SCOTTBU DESTINA REVERSE SAME AS ALL PICK	IAIN ROAD NUMBER P197/ 3, TURN LEFT I JRGH DIRECTION THEN FOLLOW THR ROU TION POINTS E ROUTE: THE REVERSE ROUTE IN 12 ABOVE, THEI -UP POINTS USING THE SAME FORWARD L PICK-UP POINTS ALONG ALL MARKED A	INTO F JTE AS N ALO ROUT ND UN	S STATED IN ROUTE 12 ABOVE TO BOTH
	UNTIL AR REVERSE	RIVING AT A DESTINATION POINT. E ROUTE:		THEN PROCEED ALONG TO ALL THE PICK-UP

	transport         Department:         Transport         Province of KwaZulu-Natal	GAZETTE LGKZNG63-2017- MAR REGION: ALL
12.5	FROM ALL PICK-UP POINTS ALONG ALL MARKED AND UNMARKED THEN FOLLOW THE ROUTE TO THE DESTINATION POINTS. REVERSE ROUTE	ROADS PROCEED ALONG P197/ 3
	USE THE SAME REVERSE ROUTE THEN PROCEED ALONG TO ALL	THE PICK-UP POINTS.
12.6	FROM UMZINTO TAXI RANK TURN RIGHT INTO ROAD NUMBER P19 AND PROCEED ONTO AMAHLONGWA AREA STILL TRAVELLING ALC INTO ROAD NUMBER P78. CONTINUE ALONG AND PASS CRAIGIEBU UMKOMAAS P78 BECOMES MACLEAN STREET THEN TURN RIGHT I LEFT INTO BISSET STREET AND PARK IN THE TAXI RANK AT THE C AND BISSET STREET. REVERSE ROUTE: FROM THE RANK IN UMKOMAAS PROCEED ALONG PATTERSON ST THEN JOIN ROAD NUMBER P78 AND DRIVE BACKWARDS TO THE S	DNG THE SAME ROAD, TURN RIGHT JRN AND ON ARRIVAL AT INTO ROBINSON STREET AND THEN CORNER OF PATTERSON STREET
	FORWARD ROUTE.	
12.7	DUDUDU TO DURBAN FROM DUDUDU TAXI RANK PICK-UP PASSENGERS FROM ALL MAIN UNMARKED ROADS, THEN DRIVE ALONG ROAD NUMBER P77 BECC P197/3 TURN RIGHT INTO ROAD NUMBER P78 THEN LEFT INTO N2 I DRIVE ALONG AS STATED IN ROUTE1 ABOVE.	OMING P77/ 0 WHICH BECOMES
	ALTERNATIVELY: ALONG P197/3 TURN RIGHT INTO P188 THEN LEFT INTO N2 FREEW STATED IN ROUTE 1 ABOUVE. REVERSE ROUTE:	VAY NORTH AND PROCEED AS
	FROM NUMBER 68A IN DURBAN DRIVE BACKWARDS AS STATED AN FREEWAY EITHER TURN RIGHT INTO ROAD NUMBER P188 OR TAK JOIN ROAD NUMBER P78 TOWARDS THE LEFT THEN DRIVE BACK T SAME FORWARD ROUTE.	E AN OFF RAMP AT UMKOMAAS AND
12.8	VULINDLELA RURAL AREA TO UMKOMAAS	
	FROM PICK-UP POINTS IN ALL SETTLEMENTS IN VULINDLELA AREA UNMARKED ROADS SUCH AS D963, D152, D736, ETC THEN PROCED AND / OR D1112 TOWARDS DUDUDU PICK-UP PASSENGERS AT TSI TAXI RANK THEN DRIVE BACKWARDS ALONG THE SAME ROADS. F RIGHT INTO ROAD NUMBER P197 /3 THEN LEFT INTO ROAD NUMBE THEN RIGHT INTO ROBINSON STREET AND LEFT INTO BISSET STR PATTERSON STREET AND BISSET STREEET IN UMKOAAS TAXI RAM	ED ALONG CROWDER MAIN ROAD HENKOMBE AREA AND EMSAHWENI FROM CROWDER MAIN ROAD TURN ERP78 AND PROCEED STRAIGHT EET THEN PARK AT A CORNER OF
	REVERSE ROUTE: FROM UMKOMAAS TAXI RANK JOIN PATTERSON STREET BECOMIN PROCEED ALONG JOINING ROAD NUMBER P78 EITHER TURN RIGH PROCEED ALONG ROAD NUMBER P78 AND TURN RIGHT INTO P197 ROAD USING THE SAME FORWARD ROUTE IN REVERSE.	IT INTO CALENDULA AVENUE THEN
12.9	AMANDAWE TO DURBAN	
	FROM AMANDAWE JUCTION TAXI RANK PROCEED ALONG R102 / P TOWARDS NORTH AND DRIVE ALONG AS STATED ABOVE IN ROUT ALTERNATIVELY:	E 1.
	FROM AMANDAWE JUNCTION TAXI RANK PROCEED ALONG ROAD ROAD NUMBER P78 THEN LEFT INTO N2 FREEWAY NORTH AND TH 1. ALTERNATIVELY:	
	DROM AMANDAWE JUNCTION TAXI RANK PROCEED ALONG ROAD AND AFTER PASSING SAPPI THEN MAGABHENI AND TURN RIGHT A	

# **CONTINUES ON PAGE 258 - PART 3**

This gazette is also available free online at www.gpwonline.co.za



KwaZulu-Natal Province KwaZulu-Natal Provinsie

Isifundazwe saKwaZulu-Natali

# Provincial Gazette • Provinsiale Koerant • Igazethi Yesifundazwe


(Registered at the post office as a newspaper) • (As 'n nuusblad by die poskantoor geregistreer) (Irejistiwee njengephephandaba eposihhovisi)

### PIETERMARITZBURG

Vol. 11

6 APRIL 2017 6 APRIL 2017 6 KUMBASA 2017 No. 1809

PART3 OF 3



		transport Department: Transport Province of KwaZulu-Natal	GAZETTE LGKZNG63-2017- MAR REGION: ALL
12.10	AMANDA	WE TO DURBAN	
	DIRECTIO	/ANDAWE JUCTION TAXI RANK PROCEED ALONG P188 BECOMING F DN TURN LEFT INTO R102 UMKOMAAS PROCEED ALONG R102 PASS D THE DESTINATION POINTS USING THE SAME FORWARD ROUTE IN	ING IIFRACOMBE THEN
	ALTERNA	ATIVELY.	
	INTO N2 I BECOMIN STREET, PASSING ROUTE IN REVERSE 1 ABOVE DRIVE BA	MANDAWE JUCTION TAXI RANK PROCEED ALONG P197/ 3 TURN RIGI FREEWAY NORTH AND DRIVE ALONG AS STATED ABOVE IN ROUTE NG MACLEAN STREET THEN TURN RIGHT INTO PATTERSON STREET TURN LEFT INTO MOODIE STREET THE RIGHT INTO R102 FROM SC IFFRACOMBE THEN UMGABABA CONTINUED ALONG AND FOLLOW N 1 ABOVE. E ROUTE FROM RANK NUMBER 68A IN DURBAN FOLLOW THE REVEN THEN ALONG N2 FREEWAY EITHER TAKE AN OFF RAMP AT UMKOM ACKWARDS USING THE SAME FORWARD ROUTE IN REVERSE TO TH FT INTO R102 SCOTTBURGH THEN RIGHT INTO P188 AND DRIVE BAG	1 CARRY ON WITH P78 BECOMING HARVEY OTTBURGH. AFTER THE SAME FORWARD RSE ROUTE AS STATED IN IAAS AND JOIN P78 THEN IE STARTING POINT OR
12.11	SCOTTBL	JRGH TO ISIPINGO.	
	PARK RY USING TI LEFT INT NUMBER FREEWA ABOVE. A WILCOX I	COTTBURGH TAXI RANK PROCEED ALONG AIRTH STREET THEN TUP INE CONTINUE ALONG PASSING UMKOMAAS THEN IIFRACOMBE AND HE SAME FORWARD ROUTE IN 1 OR ALTERNATIVELY, ALONG ON R O R102 SCOTTBURGH BECOMING P188 DRIVE STRAIGHT AND TURN P197/ 3 PASSING AMAHLONGWA AREA THEN TURN RIGHT INTO P78 Y NORTH TOWARDS AMANZIMTOTI THEN FOLLOW THE SAME DIREC ALONG N2 FREEWAY TURN LEFT INTO JOYNER ROAD (PROSPECTO) ROAD M35 LEFT INTO PROSPECTON ROAD AND LEFT AGAIN INTO O TO ALEXANDER ROAD THEN PROCEED STRAIGHT TO THE TAXI RAM	D CONTINUED ALONG R102 102 PARK RYNE TURN I RIGHT INTO ROAD 3 AND LEFT INTO N2 CTION AS IN ROUTE 1 N WEST) RIGHT INTO ILD MAIN ROAD THEN
	REVERSE	E ROUTE.	
	THEN RIC	IPINGO TAXI RANK PROCEED ONTO ALEXANDER AVENUE AND LEFT GHT INTO INWABI ROAD AND TURN LEFT INTO OLD MAIN ROAD AND CTON ROAD AND DRIVE BACK TO THE STARTING POINT USING THE RSE.	THEN RIGHT INTO



Department: Transport **Province of KwaZulu-Natal**  GAZETTE LGKZNG63-2017-

MAR REGION: ALL

12.12 UMKOMAAS TO DURBAN

FROM THE TAXI RANK IN UMKOMAAS DRIVE ALONG PATTERSON STREET BECOMING HARVEY ROAD TURN LEFT INTO MOODIE STREET THEN CONTINUE AND TURN RIGHT INTO R102 FROM SCOTTBURGH, AND PROCEED STRAIGHT ALONG R102 NORTH PASSING IIFRACOMBE, AND EITHER TURN LEFT INTO P491 WHICH LEADS TO N2 FREEWAY TOWARDS NORTH.

ALTERNATIVELY.

FOR THE PURPOSES OF SETTING DOWN PASSENGERS EN ROUTE CONTINUE ALONG R102. TURN LEFT INTO R603 (KINGSWAY/WINKLESPRUIT) AND RIGHT INTO N2 ON RAMP PROCEED ALONG N2 FREEWAY THEN LEFT INTO SEADOONE ROAD DOONSIDE OFF RAMP AFTER SETTING DOWN PASSENGERS AT A DESIGNATED AREA DRIVE BACK TO N2 FREEWAY NORTHWADS. TURN LEFT INTO ADAMS ROAD OFF RAMP AND LEFT INTO LEWIS DRIVE THEN LEFT AGAIN INTO ADAMS ROAD IN AMANZIMTOTI. TURN RIGHT INTO KINGSWAY R102 AND LEFT INTO ADAMS ROAD AND THEN DRIVE BACK INTO N2 FREEWAY.

ALTERNATIVELY,

TURN LEFT INTO MOSS KOLNIC DRIVE, RIGHT INTO R102 KINGSWAY AND THEN PROCEED ALONG R102 PASSING KINGSWAY HISPITAL. LEFT INTO HEATHER ROAD AND LEFT AGAIN INTO DICKENS ROAD THEN RIGHT INTO N2 FREEWAY NORTHWARDS AND CONTINUED DRIVING ALONG THE FREEWAY. ON ARRIVAL AT PROSPECTON TURN LEFT INTO JOYNER ROAD BECOMING JEFFELS ROAD AND PROCEED ALONG THEN TURN RIGHT INTO WILCOX ROAD M35 AND THEN TURN RIGHT INTO PROSPECTON ROAD THEN LEFT INTO N2 FREEWAY NORTHWARDS AND PROCEED ALONG TOWARDS DURBAN.

ALTERNATIVELY.

TURN LEFT INTO PROSPECTON ROAD AND RIGHT INTO OLD MAIN ROAD AND RIGHT INTO PRINCE MCWAYIZENI DRIVE. TURN RIGHT INTO M30 THEN JOIN R102 SOUTH COAST ROAD TOWARDS MEREBANK THEN DURBAN.

ALTERNATEVELY,

FROM OLD MAIN ROAD IN ISIPINGO AREA TURN RIGHT INTO RANA ROAD THEN THEN LEFT INTO R102 TOWARDS DURBAN. PROCEED ALONG AND JOIN M4 INKOSI ALBERT LUTHULI AND CONTINUE DRIVING ALONG M4, OR TURN LEFT INTO AN OFF RAMP NEAR CLAIRWOOD HORSE RACE COURSE AND PROCEED ALONG HIMALAYAS ROAD THEN TURN RIGHT INTO R102 SOUTH COAST ROAD THEN CARRY ON ALONG R102 SOUTH COAST ROAD.

ALTERNATIVELY,

TURN RIGHT INTO QUALITY STREET IN JACOBS EITHER TURN LEFT INTO M4 INKOSI ALBERT OR PRECEED ALONG QUALITY STREET THEN TURN LEFT INTO BALFOR ROAD BECOMING JACOBS ROAD THEN RIGHT INTO M4 ON RAMP AND DRIVE ALONG TOWARDS DURBAN. ALONG SOUTH COAST ROAD R102 EITHER. (A) TURN LEFT INTO M7 / EDWIN SWALES DRIVE THEN RIGHT INTO R102 UMBILO DIRECTION AND PROCEED ALONG R102N BECOMING UMBILO ROAD AND FINALLY TURN RIGHT INTO BEREA AND JOIN WEST STREET ... (B) PROCEED AND JOIN WISLEY ROAD TOWARDS MAYDON WARF THEN JOIN MYDON ROAD AND TURN LEFT INTO M11 / MOORE ROAD. (c)left into m7 right on m5 towards umbilo direction again into umbilo road becoming then drive forward as stated in paragraph 9A0 above. 12.13 UMKOMAAS TO UMGABABA. FROM THE TAXI RANK IN UMKOMAAS DRIVE ALONG PATTERSON STREET BECOMING HARVEY STREET THEN TURN LEFT INTO MOODIE STREET AND RIGHT INTO R102 FROM SCOTTBURGH. CONTINUED ALONG PASSING IIFRACOMBE THEN ARRIVE AT UMGABABA. REVERSE ROUTE: FROM A TAXI RANK IN UMGABABA JOIN R102 THEN DRIVE ALONG BACK TO THE STARTING POINT.

			<b>transport</b> Department: Transport Province of KwaZulu-Natal		GAZETTE LGKZNG63-2017- MAR REGION: ALL
1	2.14	ETC. AND	PROCEED ALONG ROAD NU FINATION POINTS.	ND UNMARKED ROADS SUCH AS D IMBER P77 AND DRIVE ALONG AS	
		FROM PIC	CK-UP NUMBER 68A IN DURE	AN DRIVE BACKWARDS AS STATE N AS GIVEN IN ROUTE 4 BACK TO	
1	2.15	DRIVE AL	ONG MARKED AND UNMARK	NTS SUCH AS VISHAVISHA, MOSH, ED ROADS SUCH AS D965, D970, I ALONG AS STATED IN ROUTE 2 AB	D1101, ETC PROCEED ALONG
		-	NK NUMBER 68A IN DURBAN	I DRIVE BACKWARDS AS STATED I E DIFFERENT PICK-UP POINTS MEI	

		<b>transport</b> Department: Transport Province of KwaZulu-Natal		GAZETTE LGKZNG63-2017- MAR REGION: ALL
1)	Application N	lumber: APP0085985	2)	Gazette Number: LGKZNG63-2017-MAR
3)	Applicant: M ID NO. 51091 Association:		4)	Applicant Address: D494 NTUZUMA DURBAN KWA-ZULU NATAL 4359
5)	Existing Lice ID NO. NOT A	nce Holder: NOT APPLICABLE APPLICABLE	6)	Existing Licence Holder Address: NOT APPLICABLE
7)	Type of appli	cation: NEW OPERATING LICENCE	8)	<b>Operating Licence Number:</b> LGKZN1403000270
9) 11)		: MINIBUS TAXI ATER NORTH	10)	1 X 9-16 (SEATED) + 0 (STANDING)
12.1	FROM SO LEOPOLD ON- RAMF	LDIERS WAY TAXI RANK, RIGHT INTO FIEL STREET, INTO CANNONGATE ROAD, INTO	D THE	REET, LEFT INTO LEOPOLD STREET, ALONG N3, WESTBOUND, ALONG THE N3, INTO THE A ROAD OFF RAMP, LEFT INTO INANDA ROAD NY OF THE ABOVE ROUTES.
12.2	INANDA R ROAD, RIG INTO BRIG STANGEF STREET, I LEOPOLD	GHT INTO ÑORTH COAST ROAD, INTO UM( CKHILL ROAD, INTO POINT, INTO POINT RO & STREET, LEFT INTO ORDNANCE ROAD, L	GENI DAD, F EFT I D TO , LEF	NTO SOLDIERS WAY, RIGHT INTO QUEEN SOLDIERS WAY TAXI RANK, OR LEFT INTO
12.3	AVENUE, NO.10648 NO.10658 KHANGEL CASTLEH ROAD (M2 LEFT INTO ALONG TH AND RETI EXPRESS INTO KHA INTO CAS INANDA R LINDELAN AVENUE, 106585, IN RIGHT INTO LEFT INTO INANDA R NB ALL TH ALTERNA FORWAR INANDA R ROAD, RH OR FIELD LANE PRO FORWARI INANDA R ROAD, RH OR FIELD LANE PRO FORWARI INANDA R RAMP TO INTO BRIO EASTBOL	ILL DRIVE, LEFT INTO HILLDALE DRIVE, RI 21).FROM AN INFORMAL RANK (KWANDLAI D NEWLANDS EXPRESS WAY, TURN RIGH HIS ROAD PASSING THE ROAD TO EMOLW JRN ALONG THE SAME ROUTE TO NEWLA WAY, TURN RIGHT INTO DUKUZA ROAD, WAY, TURN RIGHT INTO DUKUZA ROAD, NGELA STREET, ALONG KHANGELA STRE TLEHILL DRIVE, LEFT INTO HILLDALE DRIV 20AD (M21).1.3 FORWARD ROUTE FROM IN 11 NEAR NEWLANDS EXPRESS WAY (DIRT RIGHT INTO STREET NO 106487, ALONG S 10 STREET NO 106583, RIGHT INTO INGC TO KHANGELA STREET, ALONG KHANGELA CASTLEHILL DRIVE, LEFT INTO HILLDALE 20AD (21). HE ROUTES BELOW ORIGINATE FROM THE TE ROUTE: D CAD (M21), INTO INANDA HIGHWAY, BACK GHT INTO NORTH COAST ROAD, INTO UMO STREET, LEFT INTO LEOPOLD STREET, R DCEEDING TO WARWICK AVENUE/CANON D ROUTE 20AD (M21), INTO INANDA HIGHWAY, BACK THE N2, LEFT INTO NEW UMGENI ROAD (I CKFIELD ROAD, RIGHT INTO RANDLES RO	NTO TINTO ONEV IGHT I NZI ) L TINTO (ENI C ITURN ET, R VE, RI IFORI TURN ET, R VE, RI IFORI TURN ET, R VE, RI IFORI TURN ET, R VE, RI IFORI TURN ET, R VE, RI IFORI TURN ET, R VE, R I I SORI TURN ET, R VE, R I I SORI TURN ET, R VE, R I I SORI TURN ET, R I SORI TURN ET, R I SORI E SORI TURN E SORI TURN E SORI TURN E SORI I SORI TURN E SORI I SORI SOR	STREET NO. 106604), RIGHT INTO STREET O STREET NO. 106585, INTO STREET VLANDS EXPRESS WAY, RIGHT INTO INTO NEWLANDS EXPRESS WAY, LEFT INTO NTO BRIARDALE DRIVE, RIGHT INTO INANDA INDELANI ON NEW ROAD, ALONG NEW ROAD, O AN UNNAMED ROAD TO THE QUARRY, EXPRESS WAY, TURN RIGHT INTO NEWLANDS RIGHT INTO NEWLANDS EXPRESS WAY, LEFT IGHT INTO NEWLANDS EXPRESS WAY, LEFT GHT INTO NEWLANDS EXPRESS WAY, LEFT GHT INTO NEWLANDS EXPRESS WAY, LEFT ON 106487, TURN RIGHT INTO VXAMU TNO 106487, TURN RIGHT INTO STREET NO 106487, TURN RIGHT INTO STREET NO DRIVE, LEFT INTO NEWLANDS EXPRESS WAY, REET, RIGHT INTO BRIADALE DRIVE, RIGHT INTO OVE STARTING POINTS.

		transport Department: Transport Province of KwaZulu-Nata		GAZETTE LGKZNG63-2017- MAR
				REGION: ALL
12.4	WAY, LEF MALANDI LEFT INT (M12), IN	T INTO MPANGELE ROAD, ELA ROAD, RIGHT INTO THE O RINALDO ROAD, LEFT IN TO LIGHTHOUSE ROAD, LEI TANAGER WAY DIRECT AN	G THE ROUTES DESCRIBED IN ABO ALONG MPANGELE ROAD, LEFT INT E ON-RAMP TO KWAMASHU HIGHWA TO UMHLANGA ROCKS DRIVE, ALON FT INTO TANAGER WAY AND PROCE ND RETURN ALONG THE SAME ROU	O MALANDELA ROAD, ALONG AY (M25), ALONG M25 INTO R102, IG UMHLANGA ROCKS DRIVE ED TO AN APPROVED TAXI
	LEFT INT OFF-RAM RIGHT IN	O THE OFF-RAMP TO M41,    P, TURN LEFT INTO UMHLA TO LIGHTHOUSE ROAD, LE	NTO THE ON-RAMP TO THE NATION RIGHT INTO M41, ALONG M41, LEFT NGA ROCKS DRIVE, ALONG UMHLA FT INTO TANAGER WAY AND PROCI ND RETURN ALONG THE SAME ROU	INTO UMHLANGA ROCKS DRIVE NGA ROCKS DRIVE, TURN EED TO THE APPROVED TAXI
12.5	LINDELA	NI TO KWAMASHU STATION	I – TOWN CENTRE.	
	NEWLAN PROCEE TOWN CE	DS EXPRESS WAY, LEFT IN D ALONG MALANDELA ROA ENTRE DIRECT AND RETUR	G THE ROUTES DETAILED ABOVE WI TO MPANGELE ROAD, LEFT INTO M D TO KWAMASHU MAIN / MALANDEL N ALONG THE SAME ROUTE IN REV	ALANDELA ROAD AND A ROAD TAXI RANK AT THE ERSE.
12.6	ROAD (R	102), INTO NORTH COAST F JANDA ROAD, INTO INANDA	RIGHT INTO FIELD STREET, INTO AL ROAD, LEFT INTO SEA COW LAKE RC A HIGHWAY AND CONTINUE AS PER	DAD, INTO INANDA ROAD (21),
12.7	LINDELA	NI TO DURBAN.		
	INTO VXA STREET NO.10658 KHANGE	MU AVENUE, OR, (RIGHT II NO.106487, ALONG STREET 13, RIGHT INTO INGCEBO D LA STREET, ALONG KHANG IILL DRIVE, LEFT INTO HILL	NDLANZI), LINDELANI ON NEW ROA NTO DUKUZA STREET, LEFT INTO ST ' NO.106487, TURN RIGHT INTO STRI RIVE, LEFT INTO NEWLANDS EXPRE ELA STREET, RIGHT INTO NEWLANI DALE DRIVE, RIGHT INTO BRIARDAL	TREET NO.106604), RIGHT INTO EET NO.106585, INTO STREET SS WAY, RIGHT INTO DS EXPRESS WAY, LEFT INTO
	INTO NEV THIS ROA RETURN EXPRESS INTO KHA	VLANDS EXPRESS WAY, TU AD PASSING THE ROAD TO ALONG THE SAME ROUTE 3 WAY, TURN RIGHT INTO D ANGELA STREET, ALONG K	ANDLANZI), LINDELANI ON NEW ROA JRN RIGHT INTO AN UNNAMED ROA EMOLWENI CEMETRY, CONTINUE U TO NEWLANDS EXPRESS WAY, TUR DUKUZA ROAD, TURN RIGHT INTO NE HANGELA STREET, RIGHT INTO NEV D HILLDALE DRIVE, RIGHT INTO BRIA	D TO THE QUARRY, ALONG INTIL THE QUARRY AND IN RIGHT INTO NEWLANDS EWLANDS EXPRESS WAY, LEFT VLANDS EXPRESS WAY, LEFT
	(DIRT RO STREET INGCEBC KHANGE	AD), ALONG DUKUZA STRE NO.106487, TURN RIGHT IN DRIVE, LEFT INTO NEWLA A STREET, RIGHT INTO NE	ON DUKUZA STREET LINDELANI NE. ET, INTO VXAMU AVENUE, RIGHT IN TO STREET NO.106585, INTO STREE NDS EXPRESS WAY, RIGHT INTO KH WLANDS EXPRESS WAY, LEFT INTO BRIARDALE DRIVE, RIGHT INTO INA!	ITO STREET NO.106487. ALONG IT NO.106583, RIGHT INTO HANGELA STREET, ALONG D CASTLEHILL DRIVE, LEFT
	N.B. ALL	THE ROUTES BELOW ORIG	GINATE FROM THE ABOVE STARTING	G POINTS.
	INANDA F ROAD (R SOLDIER	ROAD (M21), INTO SEA COW 102), INTO SOLDIERS WAY, S WAY TAXI RANK, OR FIEL	ROUTE INANDA ROAD (M21), INTO IN / LAKE ROAD, RIGHT INTO NORTH C RIGHT INTO PINE STREET INTO FIEI .D STREET, LEFT INTO LEOPOLD ST OCEEDING TO WARWICK AVENUE/C	COAST ROAD, INTO UMGENI LD STREET AND PROCEED TO REET, RIGHT INTO WARWICK
	AN ON-R	AMP TO THE N2, LEFT INTO	) INANDA HIGHWAY, BACK INTO INAI NEW UMGENI ROAD (M19), ALONG HT INTO RANDLES ROAD, LEFT INTC	M19, RIGHT INTŐ ALPINE ROAD

		transport Department: Transport Province of KwaZulu-Natal	GAZETTE LGKZNG63-2017- MAR REGION: ALL
12.8	INTO ITHE ONTO PH	D ROUTE 3 INTO DUKUZA STREET, INTO VXAMU DRIVE, RIGHT ENDELE DRIVE, LEFT INTO NTUZUMA ACCESS ROAD, INTO IND IOENIX HIGHWAY, RIGHT INTO PARTHENON STREET, LEFT ANI RECT AND RETURN ALONG THE SAME ROUTE IN REVERSE.	OUSTRIAL PARK ROAD, LEFT
12.9	RETURN.		
	7.1. DURE	BAN TO LINDELANI FROM CANONGATE ROAD / WARWICK AVEN	NUE TAXI RANK.
	ALBERT S SEA COW WEST DR	ITO ETNA LANE, LEFT INTO WARWICK AVENUE, RIGHT INTO AL STREET, INTO UMGENI ROAD, ALONG UMGENI ROAD, INTO NO V LAKE ROAD, INTO INANDA ROAD (M21), INTO INANDA HIGHW/ RIVE, ALONG NEWLANDS WEST DRIVE, RIGHT INTO CASTLEHIL S WAY AND PROCEED TO LINDELANI USING EITHER ROUTE 1.1 DN.	RTH COAST ROAD, LEFT INTO AY, LEFT INTO NEWLANDS L DRIVE, LEFT INTO NEWLANDS
	7.2 ALTE	RNATIVELY.	
	CASTLEH	ROAD (M21), LEFT INTO BRIADALE DRIVE, LEFT INTO HILLDALE IILL DRIVE, RIGHT INTO NEWLANDS EXPRESS WAY AND PROV 'ES 1.1, 1.2 OR 1.3 IN REVERSE.	
12.10	RETURN.		
	7.3 FROM	I CANONGATE ROAD / WARWICK AVENUE TAXI RANK.	
	STREET, THE WES RAMP TO	ITO ETNA LANE, LEFT INTO WARWICK AVENUE, RIGHT INTO AL RIGHT INTO MARKET ROAD, RIGHT INTO LEOPOLD STREET, IN STERN FREEWAY (N3), INTO THE ON- RAMP TO THE N2, ALONG D INANDA ROAD, LEFT INTO INANDA ROAD (M21, INTO INANDA H RETURN ROUTE 7.1 AND ALTERNATIVE ROUTE 7.2 ABOVE.	NTO CANONGATE ROAD, INTO THE N2, LEFT INTO THE OFF-
12.11	LINDELAN	NI TO ISIPINGO.	
	ABOVE, II N2 ON-RA TURN RIG SOUTH C	NDELANI TAXI RANK, ALONG THE ROUTES WITHIN LINDELANI A NTO INANDA ROAD (M21), INTO INANDA HIGHWAY, INTO INAND AMP, INTO THE N2, ALONG THE N2, TURN LEFT INTO PROSPEC GHT INTO PROSPECTON ROAD (R102), ALONG PROSPECTON F OAST ROAD AND PROCEED TO THE APPROVED TAXI RANK IN DIRECT AND RETURN ALONG THE SAME ROUTE IN REVERSE	DA ROAD, TURN RIGHT INTO THE CTON/ISIPINGO OFF-RAMP, ROAD, TURN LEFT INTO OLD ISIPINGO CENTRAL BUSINESS

		<b>transport</b> Department: Transport		GAZETTE LGKZNG63-2017- MAR
	Additional States	Province of KwaZulu-Natal		REGION: ALL
1)	Application I	Number: APP0085997	2)	Gazette Number: LGKZNG63-2017-MAR
3)	Applicant: S ID NO. 54090 Association: ASSOCIATIC	15426081 UMGABABA SUBURB TAXI OWNERS	4)	Applicant Address: 2080 KWA-MAKHUTHA P O AMANZIMZIMTOTI DURBAN KWA-ZULU NATAL 4126
5)	Existing Lice ID NO. NOT /	ence Holder: NOT APPLICABLE APPLICABLE	6)	Existing Licence Holder Address: NOT APPLICABLE
7)	Type of appl	ication: NEW OPERATING LICENCE	8)	Operating Licence Number: LGKZN1103000287
9)	Vehicle Type		10)	1 X 15 (SEATED) + 0 (STANDING)
11)	Region: NIN	GIZMU 1		
12.1	ON A8331 LEFT ON LEFT P72 PICK ANE STATION DROP, TL R102/ KIN ROAD, TL ALEXAND ALEXAND M4/ ALBE LOADING RIGHT IN	I PICK AND DROP, TURN LEFT R102, PROC P97 OR TURN LEFT ON D1062 PICK AND D 8 PICK AND DROP, TURN AROUND AT AFF D DROP, TURN RIGHT P578 PICK AND DRO PICK AND DROP, TURN LEFT P578 PICK A JRN LEFT P578 PICK AND DROP, TURN RIG IGSWAY ROAD AND PICK AND DROP, BEC JRN RIGHT ALEXANDRA AVENUE, TURN A DRA AVENUE, TURN LEFT OLD MAIN ROAD DRA AVENUE, TURN LEFT OLD MAIN ROAD RT LUTHULI HIGHWAY, TURN LEFT MOOR , TURN RIGHT WEST STREET, RIGHT INTO	CEED I DROP, RICA C PP, TUP, ND DF GHT N: OMIN( ROUN D, TURI D, TURI RE ROA D BROD	N AROUND AT THE ISIPINGO TAXI RANK ON N RIGHT R102, TURN LEFT TO N2, TURN LEFT
12.2	FROM TA NORTHBO ROAD, TU		PICK A	ND DROP, TURN RIGHT N2, TURN LEFT ADAMS IND PICK AND DROP, TURN RIGHT ALEXANDRA
	ARAUCAF PROCEEI PICK ANE AND DRC	DROP, PASS AMAZIMTOTI STATION PICK	) at k Beac ( and	
12.3	ISIPHING	O TO UMKHOMAAS.		
	LANE, TU TURN RIC ROAD BE PROCEEI AND DRC SOUTHBO , PICK AN BOTH RO PICK ANE A83272, T HARVEY	RN LEFT OLD MAIN ROAD, TURN RIGHT T GHT N2, LEFT ADAMS ROAD, RIGHT KINGS COMING KINGSWAY ROAD/ R102, PICK AN D ALONG R102 AND DROP AT WINKELSPR P, RETURN BACK TO R102, PROCEED AL DUND,TURN RIGHT P578 PICK AND DROP. ND DROP ON P197 EITHER TURN LEFT ON ADS AND TURN RIGHT R102, PROCEED A D DROP, TURN RIGHT R83303, TURN RIGHT	o Prc Way F Id Dr Uit, Li Dng R Turn D1062 Long T A833 Reet Jrn P	EFT INTO UMGABABA RAILWAY STATION, PICK 102, PROCEED ALONG R102 I LEFT P197 PICK AND DROP, TURN RIGHT P728 2 OR TURN RIGHT P97 PICK AND DROP ALONG R102 PASS IIFRACOMBE RAILWAY STATION 307, TURN LEFT A8327, TURN AROUND ON , TURN LEFT BARROW STREET, TURN RIGHT ATTERSON STREET AND RANK OUTSIDE

		<b>transport</b> Department: Transport Province of KwaZulu-Natal		GAZETTE LGKZNG63-2017- MAR REGION: ALL
1)	Application N	lumber: APP0086004	2)	Gazette Number: LGKZNG63-2017-MAR
3)	Applicant: Z ID NO. 58100 Association:		4)	Applicant Address: 20 HAYNES ROAD BISLEY, PMBURG KWA ZULU NATAL 3202
5)	Existing Lice ID NO. NOT A	nce Holder: NOT APPLICABLE PPLICABLE	6)	Existing Licence Holder Address: NOT APPLICABLE
7)	Type of appli	cation: NEW OPERATING LICENCE	8)	Operating Licence Number: LGKZN0403000208
9)	Vehicle Type	: MINIBUS	10)	1 X 15 (SEATED) + 0 (STANDING)
11)	Region: UMO	SUNGUNDLOVU		
12.1	<ul> <li>INBOUND FROM MATHUNGA ROAD TERMINUS (KPE0002) TO SLATTER STREET TAXI TERMINAL (KPC0023) ROUTE : MATHUNGA, MBABAZANE, NCEMA, SUTHERLAND, MOSESMABHIDA (EDENDALE), LONGMARKET (LANGALIBALELE), RETIEF, PIETERMARITZ, SLATTER</li> <li>OUTBOUND: FROM (ORIGIN) : SLATTER STREET TAXI TERMINAL (KPC0023) TO (DESTINATION) : MATHUNGA ROAD TERMINUS (KPE0002) ROUTE : PIETERMARITZ, PINE, MOSES MABHIDA (EDENDALE) SUTHERLAND, NCEMA, MBABAZANE, MATHUNGA</li> <li>ALTERNATIVE ROUTES INBOUND A. MATHUNGA, MBABAZANE, NCEMA, SURTHERLAND, EDENDALE, NEWPORT, PALFRAM, BUNTINE, NEWPORT, EDENDALE, LANGALIBALELE (LONGMARKET, RETIEF, PIETERMARITZ OUTBOUND : A. PIETERMARITZ, WEST STREET BUS/TAXISTATION, WEST, LOOP, EDENDALE, NEWPORT, BUNTINE, PALFRAMAN, EDENDALE SUTHERLAND, NCEMA, MBABAZANE, MATHUNGA.</li> </ul>			



		<b>transport</b> Department: Transport Province of KwaZulu-Natal		GAZETTE LGKZNG63-2017- MAR
12.3	IMBALI 1	&2 (VIA FJSITHOLE OR MTHO	MBOTHI)	REGION: ALL
			)2) SLATTER STREET TAXI TERMINA	AL(KPC0023).
			IOLE, SUTHERLAND, MOSES MABHII BALELE), RETIEF, PIETERMARITZ, S	
	оитвои	IND.		
	SLATTER	R STREET TAXI TERMINAL (KF	2C0023) TO MATHUNGA ROAD TERM	IINAS (KPE0002)
		_ATTER STREET, PIETERMAR OLE, SINKWAZI, MATHUNGA.	ITZ, PINE, MOSES MABHIDA EDENDA	ALE, SUTHERLANDS,
	ALTERN	ATIVE ROUTE		
	INBOUN	Э.		
			ELE,SIKALE,MTHOMBOTHI,SIBHUBH ELE (LONGMARKET), RETIEF, PIETEF	
	ОИТВОИ	IND:		
		ERMARITZ, WEST STREET BU DLE, SINKWAZI, MATHUNGA.	JS/TAXI STATION, WEST, LOOP, EDE	ENDALE, SUTHERLAND,
		ERMARITZ, WEST STREET BU OLE,SINKWAZI,MATHUNGA.	JS/TAXI, STATION, WEST, BURGER,	EDENDALE,SUTHERLAND,
		ERMARITZ, WEST STREET BU LE, SUTHERLAND, F.J.SITHOL	JS/TAXI STATION, WEST, PRINCE AL .E, SINKWAZI, MATHUNGA.	FRED, CAMPDRIFT,
			JS/TAXI STATION STATION, WEST, L THI, SIKALE, MBHELEMBHELE, SINK	
			JS/TAXISTATION,WEST,BURGER,ED HI,SIKALE,MBHELEMBHELE,SIKWAZ	
			JS/TAXI STATION, WEST, PRINCE AL , MTHOMBOTHI, SIKALE, MBHELEME	

		<b>transport</b> Department: Transport Province of KwaZulu-Natal		GAZETTE LGKZNG63-2017- MAR REGION: ALL
1)	Application N	lumber: APP0086023	2)	Gazette Number: LGKZNG63-2017-MAR
3)	Applicant: Z ID NO. 58100 Association:		4)	Applicant Address: 20 HAYNES ROAD BISLEY, PMBURG KWA ZULU NATAL 3201
5)	Existing Lice ID NO. NOT A	nce Holder: NOT APPLICABLE PPLICABLE	6)	Existing Licence Holder Address: NOT APPLICABLE
7)	Type of appli	cation: NEW OPERATING LICENCE	8)	<b>Operating Licence Number:</b> LGKZN0403000258
9)	Vehicle Type	: MINIBUS	10)	1 X 15 (SEATED) + 0 (STANDING)
11)	Region: UMG	UNGUNDLOVU		
12.1				



Department: Transport **Province of KwaZulu-Natal**  GAZETTE

LGKZNG63-2017-MAR REGION: ALL

12.2

FROM MATHUNGA, HLOKOHLOKO, SIGWACA, HLAKANYATHINKWAZI, NTENGU,NTIYANE, NQIMFI, THENDELE, NKOMBE,NKWAZI,MPALA,SINKWAZI, MBHELEMBHELE, NOGWAJA, MPUNZI, NXALA, WILLOFONTEIN, F.J.SITHOLE SUTHERLAND, MOSES MABHIDA(EDENDALE),LONGMARKET (LANGALIBALIBALELE), RETIEF, PIETERMARITZ, SLATTER

#### OUT BOUND

FROM PIETERMARITZ, PINE, MOSES MABHIDA (EDENDALE)SUTHERLAND, F.J.SITHOLE, WILLOFONTEIN, NXALA, MPUNZI, NOGWAJA, MBHELEBHELE, SINKWAZI, MPALA, NKWAZIKHOMBE, THENDELE, NQOMFI, NTIYANE, NTENGU, NKWAZI, HLALANYATHI,SIGWACA, HLOKOHLOKO, MATHUNGA

#### ALTERNATIVE ROUTE

MATHUNGA, HLOKOHLOKO, SIGWACA, HLAKANYATHINKWAZI, NTENGU, NTIYANE, NQOMFI, THENDELEKHOMBE, NKWAZI, MPALA, SINKWAZI, MBHELEMBHELE, NOGWAJAMPUNZI, NXALA, NKONKA, WILLOWFONTEIN, F.J.SITHOLE, SUTHERLAND, MOSES MABHIDA(EDENDALE), LONG MARKET (LANGALIBALELE), RETIEF, PIETERMARITZ, SLATTER

#### INBOUND OUT BOUND :

PITERMARITZ, PINE, MOSES MABHIDA(EDENDALE) SUTHERLAND, F.J.SITHOLE, WILLOWFONTEIN, NKONKA, NXALA, MPUNZI, NOGWAJA, MBHELEMBHELE, SINKWAZI, MPALA, NKWAZI, KHOMBE, THENDELE NQOMFI, NTIYANE, NTENGU, NKAZI, HLALANYATHI, SIGWACA, HLOKOHLOKO, MATHUNGA

FROM C19, C9, CALUZA, MR7, MOSES MABHIDA (EDENDALE), LANGALIBALELE (LONGMARKET STREET), BOSHOFF STREET

### OUTBOUND

PIETERMARITZ STREET, PINE STREET, EDENDALE, MR7, CALUZA, C9, C19

### ALTERNATIVE ROUTE

FROM C19, C9, CALUZA, MR7, MOSES MABHIDA (EDENDALE), LANGALIBALELE (LONGMARKET STREET), RETIEF STREET, CHURCH STREET C19, C9, CALUZA, MR7, MOSES MABHIDA (EDENDALE), LANGALIBALELE (LONGMARKET STREET), RETIEF STREET, PIETERMARITZ STREET, BOURKE STREET, CHURCH STREET C19, C9, CALUZA, MR7, MOSES MABHIDA (EDENDALE), LANGALIBALELE (LONGMARKET STREET), RETIEF STREET, PIETERMARITZ STREET, SYMONS, CHURCH STREET, BOSHOFF STREET

### OUTBOUND

PIETERMARITZ STREET, WEST STREET BUS / TAXI STATION, WEST STREET, JABU NDLOVU STREET, MOSES MABHIDA (EDENDALE), MR7, CALUZA, C9, C19, PIETERMARITZ STREET, WEST STREET BUS / TAXI STATION

	transport         Department:         Transport         Province of KwaZulu-Natal	GAZETTE LGKZNG63-2017- MAR REGION: ALL				
12.3	IMBALI 1&2 (VIA FJSITHOLE OR MTHOMBOTHI)					
	MATHUNGA ROAD TERMINUS (KPE0002) SLATTER STREET TAXI TERMINAL(KF	PC0023).				
	FROM MATHUNGA, SINKWAZI,F.J.SITHOLE, SUTHERLAND, MOSES MABHIDA (EDENDALE),LONGMARKET, (LANGALIBALELE), RETIEF, PIETERMARITZ, SLAT	TER				
	OUTBOUND.					
	SLATTER STREET TAXI TERMINAL (KPC0023) TO MATHUNGA ROAD TERMINAS	S (KPE0002)				
	FROM SLATTER STREET, PIETERMARITZ, PINE, MOSES MABHIDA EDENDALE, F.J.SITHOLE, SINKWAZI, MATHUNGA.	SUTHERLANDS,				
	ALTERNATIVE ROUTE					
	INBOUND.					
	A. MATHUNGA, SINKWAZI, MBHELEBHELE,SIKALE,MTHOMBOTHI,SIBHUBHU, SURTHERLAND, NOSES MABHUDA (EDENDALE), LANGALIBALELE (LONGMARKET), RETIEF, PIETERMARITZ					
	OUTBOUND:					
	A.1. PIETERMARITZ, WEST STREET BUS/TAXI STATION, WEST, LOOP, EDENDA F.J.SITHOLE, SINKWAZI, MATHUNGA.	ALE, SUTHERLAND,				
	A.2. PIETERMARITZ, WEST STREET BUS/TAXI, STATION, WEST, BURGER, EDE F.J.SITHOLE,SINKWAZI,MATHUNGA.	NDALE,SUTHERLAND,				
	A.3. PIETERMARITZ, WEST STREET BUS/TAXI STATION, WEST, PRINCE ALFRE EDENDALE, SUTHERLAND, F.J.SITHOLE, SINKWAZI, MATHUNGA.	D, CAMPDRIFT,				
	B.1. PIETERMARITZ, WEST STREET BUS/TAXI STATION STATION, WEST, LOOP, EDENDALE, SUTHERLAND, SIBHUBHU, MTHOMBOTHI, SIKALE, MBHELEMBHELE, SINKWAZI, MATHUNGA.					
	B.2. PIETERMARITZ,WEST STREET BUS/TAXISTATION,WEST,BURGER,EDEND SUTHERLAND,SIBHUBHU,MTHOMBOTHI,SIKALE,MBHELEMBHELE,SIKWAZI, MA					
	B.3. PIETERMARITZ, WEST STREETBUS/TAXI STATION, WEST, PRINCE ALFRE EDENDALE, SUTHERLAND, SIBHUBHU, MTHOMBOTHI, SIKALE, MBHELEMBHEI					

		<b>transport</b> Department: Transport Province of KwaZulu-Natal			GAZETTE LGKZNG63-2017- MAR REGION: ALL
1)	Application N	lumber: APP0086063	2)	Gazette Number: LG	KZNG63-2017-MAR
3)	Applicant: BAID NO. 61080 Association:		4)	Applicant Address: P.O BOX 2069 ESTCOURT KWAZULU-NATAL	
				3310	
5)	Existing Lice ID NO. NOT A	nce Holder: NOT APPLICABLE PPLICABLE	6)	Existing Licence Hol NOT APPLICABLE	der Address:
7)	Type of appli	cation: NEW OPERATING LICENCE	8)	Operating Licence N LGKZN0303000423	umber:
9)	Vehicle Type	: MINIBUS	10)	1 X 15 (SEATED) + 0	(STANDING)
11)	Region: UTH	JKELA			
12.1	11) Region: UTHUKELA         12.1       FROM APPROVED TAXI RANK IN D1246, DUTCH GOOGHOME TURN RIGHT TO P29 LOADING TOWARDS ESCOURT PASS UMTSHEZI HIGH SCHOOL, PROCEED ALONG P29 OFFLOADING, PASS SHAYAMOYA, NEWLANDS, LOCKSLOY, WEMBEZI TOWNSHIP ALONG P29 INTO MARTIN ROAD, HELLET ROAD, RICHMOND ROAD, CONNOR STREET, TURN LEFT TO ALEXANDRA STREET INTO TAXI RANK OFFLOAD AND LOAD AND RETURN ALONG FORWARD ROUTE IN REVERSE.         ALTERNATIVE ROUTE       FROM P29 INTO HARRY MILLER ROAD, ALBERT STREET, INTO PHILLIP STREET AND ALONG ALEXANDRA STREET, INTO TAXI RANK.				

2		<b>transport</b> Department: Transport Province of KwaZulu-Natal				GAZETTE LGKZNG63-2017- MAR REGION: ALL
1)	Application	Number: APP0086266	:	2)	Gazette Number: LGK	ZNG63-2017-MAR
3)	Applicant: D ID NO. 75032 Association: ASSOCIATIC	285189086 NEWLANDS EAST TAXI OWN		4)	Applicant Address: 70 HANGBENGER RD NEWLANDS EAST, DU KWA ZULU NATAL 4037	
5)	Existing Lice ID NO. NOT	ence Holder: NOT APPLICABL APPLICABLE	E	6)	Existing Licence Hold NOT APPLICABLE	der Address:
7)	Type of appl	ication: NEW OPERATING LIC	CENCE	8)	Operating Licence Nu LGKZN1402000007	umber:
9)	Vehicle Type	: MINIBUS TAXI		10)	1 X 9-16 (SEATED) + (	) (STANDING)
11)	Region: GRE	ATER NORTH				
12.1	"18/1/10/2 INANDA F ROAD, RI INTO LA I FROM ST	ARTING POINT IN NEWLAND /3, EXITING NEWLANDS EAS ROAD, INTO SEA COW LAKE F GHT ONTO THE M4, LEFT INT LUCIA MALL AND RETURN. ARTING POINT IN NEWLAND /3, FROM JOHN DORY DRIVE	T DRIVÉ, LEFT I ROAD, RIGHT IN FO LA LUCIA MA S EAST, ALONG	INTO NTO N ALL C G ROA	INANDA ROAD, INTO I NORTH COAST ROAD, NFF-RAMP, RIGHT INTO ADS IN NEWLANDS EA	NANDA HIGHWAY, INTO LEFT INTO RIVERSIDE DARMSTRONG AVENUE, ST AS PER FILE NO.
	RIGHT OF	NTO N2 NORTH, LEFT ONTO I GA ROCKS DRIVE BUSINESS	MOUNT EDGEC	OMB	E OFF-RAMP, RIGHT (	
12.2	18/1/10/23 INTO N2, INTO OLE	ARTING POINT IN NEWLAND 3, EXITING NEWLANDS EAST THEN RIGHT INTO UMGENI F 0 MAIN ROAD (PINETOWN), II ND RETURN.	DRIVE, LEFT IN ROAD (M19), PR	NTO I	NANDA ROAD, INTO II EDING TOWARDS ST 、	NANDA HIGHWAY, RIGHT JOHNS AVENUE, RIGHT
12.3	18/1/110/2 INANDA F	ARTING POINT IN NEWLAND 2/3, EXITING NEWLANDS EAS ROAD, INTO SEA COW LAKE F TO PROSPECT HALL ROAD, I	T DRIVÉ, LEFT ROAD, RIGHT IN		INANDA ROAD, INTO NORTH COAST ROAD,	INANDA HIGHWAY, INTO LEFT INTO RIVERSIDE
12.4	NO.18/1/1 INTO INA ROAD (R <sup>-</sup> STREET,	ARTING POINT IN NEWLAND 0//2/3. EXITING NEWLANDS E NDA ROAD, INTO SEA COW L 102), LEFT INTO GOBLE ROAI LEFT INTO WEST STREET, R L STREET, RIGHT INTO ESCO	AST DRIVE, LE AKE ROAD, RIC D, RIGHT INTO I IGHT INTO POIN	FT IN GHT I NMR NT R(	ITO INANDA ROAD, IN NTO NORTH COAST R AVENUE, INTO WALN DAD, PROCEEDING AL	TO INANDA HIGHWAY, OAD, INTO UMGENI UT ROAD, INTO UNION ONG POINT ROAD, LEFT



Department: Transport Province of KwaZulu-Natal

# GAZETTE

LGKZNG63-2017-MAR

**REGION: ALL** 

12.5 NEWLANDS TO DURBAN

5.FROM STARTING POINT AT JOHN DORY DRIVE IN NEWLANDS EAST, ALONG ROADS IN NEWLANDS EAST AS PER FILE NO. 18/1/10/2/3 TO RANK 53C, SOLDIERS WAY, DURBAN, AND RETURN. ALTERNATIVELY:

FROM STARTING POINT IN JOHN DORY DRIVE, NEWLANDS EAST, LEFT INTO INANDA ROAD, INTO INANDA HIGHWAY, RIGHT INTO N2, LEFT INTO UMGENI ROAD (M19), LEFT INTO GOBLE ROAD, RIGHT INTO NMR AVENUE, INTO WALNUT ROAD, RIGHT INTO ORDINANCE ROAD, LEFT INTO SOLDIERS WAY, RIGHT INTO PINE STREET, RIGHT INTO RUSSEL STREET, LEFT INTO LEOPOLD STREET, RIGHT INTO WARWICK AVENUE RIGHT INTO ALICE STREET AND INTO RAND 53C - PASSENGERS TO BE DROPPED OFF EN-ROUTE AT THE MUNICIPALITY'S APPROVED DROP OFF POINTS, AND PICKING UP ONLY AT THE ORIGINS IN ALL THE ABOVE ROUTES.

ALTERNATIVELY: FROM STARTING POINT IN JOHN DORY DRIVE, NEWLANDS EAST, EXITING NEWLANDS EAST, LEFT INTO INANDA ROAD, INTO INANDA HIGHWAY, INTO SEA COW LAKE ROAD, RIGHT INTO NORTH COAST ROAD, INTO UMGENI ROAD, INTO SOLDIERS WAY, RIGHT INTO PINE STREET, RIGHT INTO NUSSELL STREET, LEFT INTO LEOPOLD STREET, RIGHT INTO WARWICK AVENUE, RIGHT INTO ALICE STREET AND RANK 53C DROPPING OFF AND PICKING UP EN-ROUTE AT MUNICIPALITY APPROVED DROP-OFF AND PICK-UP POINTS. ALTERNATIVELY:

FROM STARTING POINT IN JOHN DORY DRIVE, NEWLANDS EAST, EXITING NEWLANDS EAST, LEFT INTO INANDA ROAD, INTO INANDA HIGHWAY, RIGHT INTO N2, LEFT INTO UMGENI ROAD (M19), RIGHT INTO ALPINE ROAD, PROCEEDING ALONG BRICKFIELD ROAD, RIGHT INTO RANDLES ROAD, ONTO N3, ALONG OLD DUTCH ROAD, INTO ALICE STREET, RIGHT INTO SOLDIERS WAY, RIGHT INTO PINE STREET, RIGHT INTO RUSSELL STREET, LEFT INTO LEOPOLD STREET, RIGHT INTO WARWICK AVENUE, RIGHT INTO ALICE STREET AND RANK 53C - DROPPING OFF AND PICKING UP EN-ROUTE AT MUNICIPALITY APPROVED DROP-OFF AND PICK-UP POINTS. SUBJECT TO THE RESTRICTION THAT ON THE FORWARD JOURNEY INTO DURBAN, ALONG ALPINE/BRICKFIELD ROADS, COMMENCING AT THE INTERSECTION OF ALPINE ROAD AND STANLEY COPLEY DRIVE, NO PASSENGERS BE PICKED UP. ON THE RETURN JOURNEY TO NEWLANDS EAST, NO PASSENGERS BE SET DOWN, ALONG BRICKFIELD/ALPINE ROADS, UNTIL REACHING THE INTERSECTION OF ALPINE ROAD AND STANLEY COPLEY DRIVE.

6.FROM STARTING POINT AT JOHN DORY DRIVE IN NEWLANDS EAST, ALONG ROADS IN NEWLANDS EAST AS PER FILE NO. 18/1/10/2/3, EXITING LEFT INTO INANDA ROAD, INTO INANDA HIGHWAY, RIGHT INTO N2, LEFT INTO N3, TRAVELLING ALONG OLD DUTCH ROAD INTO ALICE STREET, RIGHT INTO SOLDIERS WAY, AND INTO RANK 53C, PASSENGERS TO BE DROPPED OFF EN-RO.

		<b>transport</b> Department: Transport Province of KwaZulu-Natal		GAZETTE LGKZNG63-2017- MAR REGION: ALL
1)	Application I	Number: APP0085977	2)	Gazette Number: LGKZNG63-2017-MAR
3)	Applicant: P ID NO. 92121	NGQULUNGA	4)	<b>Applicant Address:</b> PRIVATE BAG X522 TUGELA FERRY 2010
5)	Existing Lice ID NO. 65031	ence Holder: MLAWULENI NGQULUNGA 75696084	6)	Existing Licence Holder Address: 836 BARACUDA ROAD LAWLEY JOHANNESBURG KWA-ZULU NATAL 2000
7)	<b>Type of appl</b> TRANSFER	ication: RENEWAL AND DECEASED	8)	Operating Licence Number: LKNKZN0114692
9)	Vehicle Type	: MINIBUS	10)	1 X 15 (SEATED) + 0 (STANDING)
<u> </u>	Region: UMZ	ZINYATHI		
12.1	POMERO POMERO From Pom to Wilson Karl Landh Hattingspir N11 follow Vrede, foll Heidelburg From Sim Anderson Commissi from DeVi Station Ta POMERO From Pom to Wilson Karl Landh Hattingspir follow N11 Laingsnek Dan Piena Lombaard R23 Pas C Johannesi (M31), Fro Anderson Commissi Street, fro	Street, Dundee, From Wilson St turn left into V man Street (R68), From Karl Landman Street ruit, from Hattingspruit follow R621 to Dannhau / N11 to Newcastle, from Newcastle turn left of ow R34 to Comelia (R103), follow R103 to Vill g, follow N3 to Johannesburg, from N3 turn left ert Road (M31) follow into End Street, From En Street to Nugget Street, From Nugget Street to oner Street turn right into Rissik Street (M9), F llers Street turn left into Wanderers, from Wan ixi Rank return. Y TO JOHANNESBURG: ALTERNATIVE 2 heroy Taxi Rank (Shepstone Street) turn right i Street, Dundee, from Wilson Street turn left into man Street (R68), from Karl Landman Street for uit, from Hattingspruit follow R621 to Dannhau to Newcastle Bypass, From Newcastle Bypas Street, from Lombaard Street, From Joub aar Street turn right onto R23 follow R23 to Sta Street, from Lombaard Street turn left into Kro Greylingstad, follow R23 Pass Balfour, follow R burg , follow N3 to Johannesburg, from N3 turn om Siemert Road (M31) follow into End Street, Street turn right into Nugget Street, from Nuggo oner Street (R24) turn right into Rissik Street (	fictoria follow user, F to R3 ers, Fr to nto R urn left rom R derers nto R3 o Victo bllow F user, fr s follow ert Str ndertco g Stre 2 (23to H n left o from F get Stro M9), fr	M2, from M2 off- ramp onto Siemert Road (M31), eet off – ramp onto Anderson Street, From t into Commissioner Street (R24), from issik Street (M9) turn right into DeVillers Street, a turn left into Noord Street Johannesburg Railway 33 Pomeroy, follow R33 to Helpmekaar, follow R33 oria Street (R68), from Victoria Street turn right into R68, from R68 turn right into R621 follow R621 to om Dannhauser follow R621 to N11, turn right N11, w N11 to Volksrus (Laingsnek Street), From reet turn right into Dan Pienaar Street (R543), From on (Botha Street), from Botha Street turn left into eet, from Krog Street exit Standerton on R23 follow Heildelburg, At Heildelburg turn right onto N3
12.2	POMERO	, , , , , , , , , , , , , , , , , , ,	3 follo	w R33 to Tugela Ferry Taxi Rank off- load & load



Department: Transport **Province of KwaZulu-Natal** 

# GAZETTE LGKZNG63-2017-

MAR REGION: ALL

12.3 ROUTE 3

POMEROY TO DUNDEE

From Pomeroy Taxi Rank (Shepstone Street) turn left onto R33 follow R33 to Helpmekaar, follow R33 to Wilson Street, Dundee, from Wilson Street (R68) turn right into Victoria Street (R68), from Victoria Street (R68) turn left into taxi rank off local and load and return.

			transport Department: Transport Province of KwaZ				GAZETTE LGKZNG63-2017- MAR REGION: ALL
1)	Ар	plication N	lumber: APP00860	17	2)	Gazette Number: LG	KZNG63-2017-MAR
	ID As	NO. 61061	<b>OSIZWENI UTREC</b>	ΗΤ Β.ΤΑΧΙ	4)	Applicant Address: P O BOX 50116 OSIZWENI KWAZULU- NATAL 2952	
			n <b>ce Holder:</b> NOT A APPLICABLE	PPLICABLE	6)	Existing Licence Hol NOT APPLICABLE	der Address:
	7) Type of application: INCREASE IN CARRYING         8) Operating Licence Number: LGKZN0103000229						umber:
9)	Ve	hicle Type	: MIDIBUS		10)	1 X 21 (SEATED) + 0	(STANDING)
11)	Re	gion: AMA	JUBA				
12.1		STREET, VAN ECK	RIGHT INTO DRAK STREET, LEFT INT	NK, TERMINUS STREE ENSBERG, LEFT INTO O AQUAMARINE STRE FT INTO VICTORIA RO	TÚGELA ET, RIG	A STREET (INCANDU I HT AMETHYST STRE	ET, RÍGHT
12.2		LEFT INT LEFT INT KIRKLANI	O OSIZ5 STREET, 1 O MR483, TURN LE	IN OSIZWENI OSIZ 7 ST TURN RIGHT INTO OSIZ FT INTO N11 ROAD, TU NTO VOORTREKKER S	2 STRI IRN RIG	EET, TURN LEFT INTO 6HT INTO ALLEN STRE	P296 STREET, TURN
12.3		STREET, STREET, LEFT INT(	TURN LEFT INTO F RIGHT INTO HARD	2296 STREET, TURN LE WICK STREET, LEFT IN ET, TURN RIGHT INTO	FT INTO	) MR483, TURN RIGH RDING STREET, RIGH	TURN RIGHT INTO OSIZ 2 T INTO ALBERT WESSELS T INTO ALLEN STREET, TERMINUS STREET TAXI
12.4		OB 2 STR INTO ALL	EET, TURN LEFT C EN STREET, LEFT		EFT IN T, TUR	FO MR483, TURN LEF N RIGHT INTO VOOR	EET, TURN RIGHT INTO T INTO N11 ROAD, RIGHT TREKKER STREET TO
12.5				NK, LEFT KIRKLAND, F R69 RIGHT INTO R618			
12.6		TURN LEF		I RIGHT INTO MR483, T			GHT INTO ALLEN STREET, THE TAXI RANK IN
12.7		-		NK LEFT KIRKLAND RI O NQUTHU TAXI RANK	-	-	11 RIGHT MR483 RIGHT
12.8		R33 RIGH	T DUMBE TAXI RAI	NK IN PAULPIETERSBU	IRG AN	D RETURN.	MR483 RIGHT R34 LEFT
12.9		LEFT R33	LEFT TO R33 VRY	NK, LEFT INTO KIRKLA HEID TAXI RANK AND F	RETURN	۱.	
12.1	0	INTO ALIO RETURN.	CE STREET LEFT IN	NK, LEFT KIRKLAND, F NTO ALBERT STREET F	RIGHT T	O UMGENI ROAD DUI	RBAN TAXI RANK AND
12.1	1			NK, LEFT KIRKLAND, F ET TO PIETERMARITZE			
12.1		TO DUND	EE TAXI RANK ANI	D RETURN.			N11 LEFT R621 LEFT R68
12.13		VOORTRE	EKKER STREET TO	INTO R34, INTO MR48 TERMINAS STREET T	AXI RAN	IK IN NEWCASTLE.	,
12.14	4	LEFT OAK		NK TERMINUS STREE PARK), LEFT ALBERT V			RIGHT ALLEN STREET, (, LEFT ALLEN, LEFT

		transport				GAZET	ГΕ
4		Department:				LGKZNG63-201	7-
		Transport Province of KwaZu	ulu Notol			MAR	
	2011 2011	FIOVINCE OF KWaZI	uiu-inalai			REGION: ALL	
12.15	ONTO HA	THORN STREET, L	EFT PANORAMA I AL STREET, LEFT	SUTHERLAND STREE DRIVE, LEFT BOUNDF INTO SUTHERLAND 2N.	RÝ ROAD (LE	NNOXTON), RIG	HT INTO
12.16	MR483, LE	EFT INTO N11 ROAI	D, RIGHT INTO AL	NTO P209 ROAD, ON LEN STREET, LEFT II IS STREET TAXI RAN	NTO KIRKLAN	ND STREET, RIG	HT INTO
12.17	RIGHT IN		, LEFT INTO KIRK	「INTO MR483, RIGHT _AND STREET, RIGH <sup>−</sup> AND RETURN.			
12.18	RIGHT IN		, LEFT INTO KIRK	D P209, LEFT INTO P2 ∠AND, RIGHT INTO V0 N.			
12.19	FROM OS RETURN.		K, RIGHT INTO MR	483, LEFT R34, RIGH <sup>-</sup>	T TO UTRECH	HT TAXI RANK A	ND
12.20	OD38 STF P296 STR HARDWIC	REET, TURN LEFT II EET, TURN LEFT IN XK STREET, LEFT IN RIGHT INTO VOOR	NTO OSIZ5 STREI NTO MR483, RIGH NTO HARDING ST	ERNESS FARM, ONT ET, TURN RIGHT INTO T INTO ALBERT WES REET, RIGHT INTO AI T TO TERMINUS STR	) OSIZ2 STRI SELS STREE LLEN STREE	EET, TURN LEFT T, TURN RIGHT T, LEFT INTO KI	<sup>-</sup> INTO INTO RKLAND
12.21	WESSELS STREET,	S STREET, RIGHT IN	NTO HARDWICK S ND STREET, RIGH	I, TURN RIGHT INTO I ITREET, LEFT INTO H IT INTO VOORTREKK IN.	ARDING STR	REET, RIGHT INT	O ALLEN
12.22	STREET,		REET, RIGHT INT	NG MR483, LEFT INT O VOORTREKKER ST N.			
12.23	INTO OB2 MR483, LE	STREET, TURN LE EFT INTO N11, TUR	EFT INTO OSIZ1 S N RIGHT INTO AL	STREET, TURN LEF TREET, TURN LEFT IN LEN STREET, LEFT IN ET TAXI RANK NEWC	NTO OSIZ1 S <sup>.</sup> NTO KIRKLAN	TREET, TURN LE ID STREET, RIG	EFT INTO
12.24	RIGHT IN	TO HARDWICK STR	REET, TURN LEFT ET, RIGHT INTO V	83, TURN RIGHT INT INTO HARDING STRE OORTREKKER STRE	EET, RIGHT II	NTO ALLEN STR	ÉET,
12.25	KIRKLAND	INDOZO VILLAGE M D STREET, RIGHT II TLE AND RETURN.	NTO VOORTREKK	T INTO N11 ROAD RIG ER STREET, RIGHT I	GHT INTO ALI NTO TERMIN	LEN STREET, LE IUS STREET TAX	eft into XI rank
12.26	FROM OS	IZWENI TOP RANK	P209 ROAD TO K	WA-MDAKANE TAXI F	RANK AND R	ETURN.	
12.27				ADADENI TOWNSHIP			
12.28	RIGHT IN		, INTO KIRKLAND	STREET, TURN LEF STREET, RIGHT INTC AND RETURN.			

RTREKKER STREET, RIGHT TO FROM OSIZWENI HIGH SCHOOL OE27 STREET, TURN RIGHT INTO P209 ROAD, ONTO P296, TURN LEFT 12.29 INTO MR483, TURN RIGHT INTO ALBERT WESSELS STREET, TURN RIGHT INTO HARDWICK STREET, LEFT INTO MURCHISON STREET, RIGHT INTO VOORTREKKER STREET TO TERMINUS STREET TAXI RANK NEWCASTLE AND RETURN. FROM OSIZWENI HIGH SCHOOL OE27 STREET, TURN RIGHT OE1 STREET, LEFT OSIZ5 STREET, TURN RIGHT INTO P209 ROAD, ONTO P296 STREET, TURN LEFT INTO MR483, RIGHT INTO ALBERT WESSELS 12.30 STREET, TURN RIGHT INTO ALLEN STREET, LEFT INTO KIRKLAND STREET, RIGHT INTO VOORTREKKER STREET, RIGHT TO TERMINUS STREET TAXI RANK NEWCASTLE AND RETURN FROM BOB SHOPPING CENTRE OSIZ8 STREET, TURN RIGHT OD17 STREET, TURN LEFT OSIZ9 STREET, LEFT INTO OD38 STREET, RIGHT INTO OSIZ8 STREET, LEFT OSIZ7 STREET, TURN RIGHT OSIZ5 12 31

STREET, TURN LEFT INTO MR483, LEFT INTO N11 ROAD, TURN RIGHT INTO ALLEN STREET, KIRKLAND STREET, RIGHT INTO VOORTREKKER STREET, TURN RIGHT TO TERMINUS STREET TAXI RANK NEWCASTLE AND RETURN.

	transport Department: Transport Province of KwaZulu-Natal	GAZETTE LGKZNG63-2017- MAR REGION: ALL
12.32	FROM MAKHANYA TAXI RANK IN OSIZWENI ALONG OA75, TURN RIGHT INTO O OSIZ1, TURN LEFT INTO MR483, TURN RIGHT INTO ALBERT WESSELS STREE HARDWICK STREET, LEFT INTO HARDING STREET, RIGHT INTO ALLEN STREI STREET, RIGHT INTO VOORTREKKER STREET TO TERMINUS STREET TAXI R RETURN.	T, TURN RIGHT INTO ET, LEFT INTO KIRKLAND
12.33	FROM OSIZWENI TAXI RANK OB1 STREET, TURN LEFT INTO MR483, RIGHT IN STREET, RIGHT INTO HARDWICK, LEFT INTO HARDING STREET, RIGHT INTO INTO KIRKLAND STREET, RIGHT INTO VOORTREKKER STREET, RIGHT INTO T RANK NEWCASTLE AND RETURN.	ALLEN STREET, LEFT
12.34	FROM MAKHANYA TAXI RANK IN OSIZWENI ALONG OA75 STREET, TURN RIGI TURN RIGHT INTO OA1 STREET, TURN LEFT OSIZ3 STREET, TURN RIGHT INT RIGHT INTO OB2 STREET, TURN LEFT INTO OSIZ1 STREET, TURN LEFT INTO ALBERT WESSELS STREET, TURN RIGHT INTO HARDWICK STREET, TURN LE STREET, RIGHT INTO ALLEN STREET, LEFT INTO KIRKLAND STREET, RIGHT I STREET TO TERMINUS STREET TAXI RANK NEWCASTLE AND RETURN.	O OB77 STREET, TURN MR483, TURN RIGHT INTO FT INTO HARDING
12.35	FROM RAMLAAN STORE, MAFAHLAWANA VILLAGE ALONG P209 ROAD, ONTO INTO MR483, TURN RIGHT INTO ALBERT WESSELS STREET, RIGHT INTO HAR INTO HARDING STREET, RIGHT INTO ALLEN STREET, LEFT INTO KIRKLAND S VOORTREKKER STREET TO TERMINUS STREET TAXI RANK NEWCASTLE AND	RDWICK STREET, LEFT TREET, RIGHT INTO
12.36	FROM BOB SHOPPING CENTRE IN OSIZWENI ALONG OSIZ8 STREET, INTO OS OSIZ9 STREET, ONTO OSIZ7 STREET, TURN RIGHT OSIZ5 STREET, TURN LEF RIGHT INTO N11 STREET, TURN LEFT INTO ALBERT WESSELS STREET, RIGH LEFT INTO KIRKLAND STREET, RIGHT INTO VOORTREKKER STREET, RIGHT I TAXI RANK NEWCASTLE AND RETURN	T INTO MR483, TURN IT INTO ALLEN STREET,
12.37	FROM GOOD HOPE SUPERMARKET, BLAAUBOSCH BRS, TURN INTO BR1, TUI RIGHT INTO ALBERT WESSELS, TURN RIGHT INTO HARDWICK STREET, LEFT INTO ALLEN STREET, INTO KIRKLAND, RIGHT INTO VOORTREKKER STREET, STREET TAXI RANK NEWCASTLE AND RETURN	INTO HARDING STREET,
12.38	FROM BOB SHOPPING CENTRE IN OSIZWENI OSIZ 8 STREET, TURN LEFT OC OSIZ 5 STREET, TURN LEFT INTO MR483, LEFT INTO N11 ROAD, TURN RIGHT TURN LEFT INTO KIRKLAND STREET, RIGHT INTO VOORTREKKER STREET, R STREET TAXI RANK NEWCASTLE AND RETURN.	INTO ALLEN STREET,
12.39	FROM KHIZANI TAXI RANK IN OSIZWENI OSIZ 5 STREET, TURN RIGHT INTO A INTO OSIZ 3 STREET, TURN LEFT OSIZ 1 STREET, TURN LEFT INTO MR483, TI WESSELS STREET, TURN RIGHT INTO HARDWICK STREET, LEFT INTO HARDI ALLEN STREET, TURN LEFT INTO KIRKLAND STREET, INTO VOORTREKKER S TERMINUS STREET TAXI RANK NEWCASTLE AND RETURN.	URN RIGHT INTO ALBERT ING STREET, RIGHT INTO

	i serie i	<b>transport</b> Department: Transport Province of KwaZulu-Na	- tal		L	GAZETTE GKZNG63-2017- IAR REGION: ALL
1)	Application N	umber: APP0086095		2)	Gazette Number: LGKZ	ZNG63-2017-MAR
3)	Applicant: S.V ID NO. 550924	/. NTOMBELA	DN	4)	Applicant Address: PO BOX 15571 ARBOR PARK NEWCASTLE 2940	
5)	Existing Licen ID NO. NOT AF	<b>ce Holder:</b> NOT APPLIC PPLICABLE	ABLE	6)	Existing Licence Holde	er Address:
7)	<b>Type of applic</b> CAPACITY AN	ation: INCREASE IN CA D COV	RRYING	8)	Operating Licence Nur LGKZN0103000564	nber:
9)	Vehicle Type:			10)	1 X 22 (SEATED) + 0 (S	STANDING)
, ·	Region: AMAJ					
12.1	LEFT INTO ROAD,TUR STREET UI	LE TO VRYHEID SIZWE MARRCHISON STREET N RIGHT TO R34 ROAD, P TO VRYHEID STATION ER TO BE PICKED AND I	,RIGHT INTO ALLE TURN LEFT AT BL I TAXI RANK AND F	EN STE LOD F RETUE	REET CONTINUE WITH I RIVER TO R34 ROAD IN RN OVER THE SAME RO	N11,TURN RIGHT P483 TO VRYHEID JOIN KERK
12.2		ZWENI TO MADADENI FI DAD TRANSPORT TO JO R1.				
12.3	PASSING E BREUERY	TO MADADENI ALL SEC MPOMPINI TEKU,KHUZ THEN USE ANY OTHER MAJUBA REGIONAL OFI	ANI THEN TURN R AUTHORISED PUE	IGHT BLIC T	TO JOIN BR2 INTO MAD RANSPORT ROUTE VIA	ADENI PASSING MADADENI SHOPPING
12.4	TOWARDS LEFT INTO RANK.RET OSIZWENI RIGHT INTO INTO NEW TO AND FR ESIMBOM STREET,LE SUTHERLA AS FORWA MANZANA INTO HARE INTO NEW TO AND FR ALBERT W LEFT INTO	EMPOMPINI AND JOIN KIRKLANDS STREET,TU JRN: SAME AS FORWAI SECTION C,D & F PASS O ALLEN STREET LEFT CASTLE TAXI RANK.RET OM.C. FROM OSIZWEN VINI,XOLANI TOWARDS I EFT INTO HARDING STR ND,TURNRIGHT INTO V	MAIN ROAD P483 , JRN INTO VOORT RD ROUTERESTRI MAKHANYA EMAP INTO KIRKLAND S I'URN: SAME AS F( I SECTION C,D & F EMPOMPINI AND J EET, RIGHT INTO A OORTREKKER ST O'OORTREKKER ST O'OORTREKS S O'OORTREKS O'OORTREKS O'OORTREKS O'OORTREKS O'OORTRESS O'OOTRES	Join N Rekke Ction Four, Tree Drwa Gema Reet D.FRC JEPE I Tree DRWA 483,T RADA VOOF	ATTURN RIGHT INTO A ER STREET INTO NEWC N: NO RESTRICTION TO JAKKALSPAN AND JOI T,TURN RIGHT INTO VC RD ROUTE.RESTRICTIO THANGINI, EMAROMENI 483, TURN RIGHT INTO STREET, LEFT INTO INTO NEWCASTLE TAX M OSIZWENI SECTION ROAD, ALBERT WESSEL T,TURN RIGHT INTO VC RD ROUTE, RESTRICTIO URN RIGHT INTO ASIPH Y STREET, RIGHT INTO RTREKKER STREET INTO	CASTLE TAXI AND FROM.B. FROM N P483 TURN N11,TURN OORTREKKER STREET DN: NO RESTRICTION , ESITOLO, HARDWICK (I RANK. RETURN:SAME C,D &F PASS KHUZANI, S ROAD,TURN RIGHT OORTREKKER STREET DN:NO RESTRICTION IEPHE ROAD ,INTO HARDWICK STREET, O NEWCASTLE TAXI
12.5	STREET,TU VOLKRUST	ROM NEWCASTLE TERI JRN LEFT INTO ALLEN S , PASS AMERSFORT EN D ERMELO TAXI RANK	STREET, INTO P354	ÍT,INT	O N11-4, PASS CHARLE	STOWN,PASS
12.6	STREET,TU ROAD,TUR ROAD,INTE STILWATEI VRYHEID,F	NIFROM NEWCASTLE T. JRN RIGHT TO ALLEN S N RIGHT TO P486 VIA B RSECTION ENTER P41 R BP GARAGE TO VRYH ASS MELMOTH,TURN L NI MAIN ROAD,TURN RI	TREET VIA ARBOF LAUCHBOSCH TO (R34),TURN LEFT / IEID,TURN RIGHT EFT TO ENKWALII	R PAR UTRE AT BLO AT CR NI NDI	K SURBURBS,TURN LE CHT,TURNRIGHT TO U OOD RIVER ON P41(R3 OSS ROADS TO PP523 JNDULU AREA,INTO P4	FT INTO N11 TRECHT 3) AND R34 VIA (R34) VAI- 7(R34) INTO

	transport         Department:         Transport         Province of KwaZulu-Natal	GAZETTE LGKZNG63-2017- MAR REGION: ALL
12.7	VOORTEKKER STREET, TURN LEFT TO KIR PARK SURBURB, TURN LEFT TO N11 TURN UTRECHT ROAD INTERSECTION ENTER P P34-3(R33), VIA STILLWATER BP GARAGE, (R33) VIA BHEKUZULU TOWNSHIP INTO P4	PROCEED STRAIGHT ACROSS TERMINUS STREET,INTO KLAND STREET,TURN RIGHT TO ALLEN STREET,VIA ARBOR RIGHT TO P486,VIA OSIZWENI TO UTRECHT,TURN RIGHT TO I1(R34),TURN LEFT AT BLOOD RIVER INTERSECTION INTO URNRIGHT AT CROSS ROAD BEFORE VRYHEID INTO P523 6(R69),VIA LOUWSBURG,TURN LEFT AT ROASD JDU,TURN LEFT TO N2 INTO PONGOLA TAXI RANK.
12.8	TO KIRKLAND STREET, TURN LEFT TO ALL STREET, TURN LEFT TO ALLEN STREET, TU VOLKRUST TURN LEFT INTO R23, PASS GF M2, OFF TO HARROW, INTO ANDERSON, TU DEVILLIERS, TURN LEFT INTO WANDERER ARK CITY RANK, DEVILLIERS STREET, TUF	EWCASTLE TAXI RANK, JOIN VOORTREKKER STREET, LEFT EN STREET, TURN LEFT TO N11 TO R23 UNTIL PIENAAR RN LEFTTO N11 TO R23 UNTIL PIENAAR STREET IN EYLINGSTRAD, BALFOUR, TURN RIGHT INTO N3, TURN INTO RN RIGHT TO RISSIK STREET, TURN RIGHT TO S, INTO PARK CITY RANK.RETURN JOUNEY, DEPART FROM N LEFT HARRISON STREET, TURN RIGHT INTO SIMMOND STREET, INTO M2 EAST INTO N3 AND THEN
12.9	TURN LEFT INTO MARCHISON STREET RIG TO JOIN P483 TURN RIGHT R34 TURN LEF	M NEWCASTLE TAXI RANK JOIN VOORTREKKER STREET SHT INTO ALLEN STREET,TURN LEFT INTO N11 TURN RIGHT TAT BLOOD RIVER TO R34 TOWARDS STILL WATER,FROM SRSBURG TAXI RANK,RETURN OVER SAME ROUTE.
12.10	MARCHISON STREET, RIGHT INTO ALLEN S P483, TURN RIGHT R34, TURN LEFT AT BLC	LE TAXI RANK JOIN VOORTREKKER STREET, TURN LEFT INTO STREET, TURN LEFT INTO N11, TURN RIGHT TO JOIN OD RIVER TO R34 TOWARDS STILL WATER CONTINUE JOIN MEMOTH ROAD UNTIL INTO ULUNDI TURN OFF RETURN ALONG THE SAME ROUTE.
12.11	EMPOMPINI JOIN P483 ROAD VIA KUBEKA MNDOZO SCHOOL KHUMALO STAND, ESIT KWACELE STOP VIA EITHER WHITE CITY I FORWARD ROUTE RESTRICTION: NO RES MAKHANYA, EMA FOUR P483 ROAD VIA EN STOP, ZIMBUTB AREA VIA EITHER WHITE C SAME AS FORWARD ROUTE. RESTRICTIO &E VIA TOP RANK, EMATHANGINI, EMAROM P483 ROAD TO DICK TURN OFF MNDOZO I RETURN: SAME AS FORWARD ROUTE. RES OSIZWENI SECTION C, D &E VIA KHUZANI, MNDOZO BUS STOP ZIMBUTHU AREA, KW	DM OSIZWENI SECTION C,D&E VIA TOP RANK TOWARDS STAND ESHLAHLENI JACKALASPAN, DICKS TURN OFF ESHINI, RAUTMANS DAIRY STOP, ZIMBUTHU AREA STOP, MADALENI TO UTRECHT TAXI RANK. RETURN AS SAME AS IRICTION TO AND FROM(B) FROM OSIZWENI SECTION VIA YONINI STOP,EMASANGWENI STOP DICKS BUS ITY OR EMADELENI UNTIL UTRECHT TAXI RANK.RETURN: N: NO RESTRICTION TO AND FROM.(C) FROM OSIZWENI C, D ENI ESITOLO ESIBOMVU XOLANI TOWARDS EMPOMPINI VIA SUS STOP TO MADELENI UNTIL UTRECHT TAXI RANK. ITRICTION: NO RESTRICTION TO AND FROM.(D)FROM MANZANA & JOIN MAIN ROAD TO P483 DICKS TURN OFF ACELE STOP VIA WHITE CITY OR EMADELENI UNTIL UTRECHT DUTE.RESTRICTION: NORESTRICTION TO AND FROM.
12.12	VOORTRKKER STREET, TURN LEFT TO KIF TO N11, PASS CHARLESTORM, INTO LANG STREET INTO R543, PASS VUKUZAKHE TO TURN LEFT TO KRUGER STREET INTO R54	TLE TAXI RANK, INTO TERMINUS STREET, TURN RIGHT TO KLAND STREET, TURN LEFT TO ALLEN STREET, TURN LEFT SNEK STREET AT VOLKRUST, TURN RIGHT AT DE KOCK VNSHIP INTO VAN REBECK STREET AT WAKKERSTROOM, 3, PASS DURKERS DORP (MAPOLA) INTO KERK STREET AT REET, TURN LEFT INTO WESTEND STREET, INTO PIET RETIEF
12.13		TAXI RANK VOORTREKKER STREET TURN TO KIRKLAND O N11, BYPASS LADYSMITH, ESTCOURT, MOOIRIVER, IT PINETOWN.
12.14	N11, BYPASS DANHAUSER TO DUNDEE TA	K INTO VOORTREKKER SRTEET, TURN TO ALLEN STREET TO XI RANK AND RETURN. NO PICKING UP EN ROUTE ON DROPPING OFF EN ROUTE ON RETURN JOURNEY.
12.15	N11,TO LADYSMITH TAXI RANK AND RETU	ANK INTO VOORTREKKER STREET,TURN ALLEN STREET TO RN WITH PASSENGER VIA SAME ROUTE.NO PICKING UP EN ING UP OR DROPING OFF EN ROUTE ON RETURN JOURNEY.
12.16	STREET, TURN ALLEN STREET TAKE N11 E MOOIRIVER, HOWICK TO PITERMARITZBUI	LE TAXI INTO VOORTREKKER STREET TURN KIRKLAND YPASS LADYSMITH,ESTCOURT TO N3 BYPASS RG AND RETURN WITH PASSENGERS VIA SAME ROUTE.NO RNEY,NO PICKING UP OR DROPPING OFF EN ROUTE ON



Department: Transport **Province of KwaZulu-Natal** 

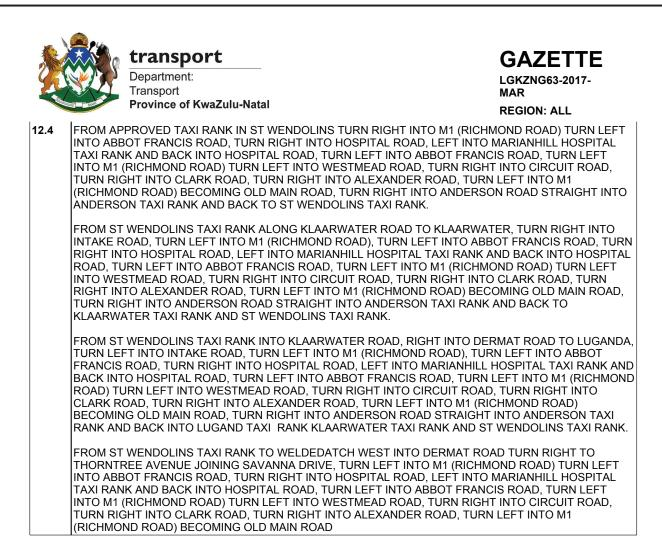
# GAZETTE

LGKZNG63-2017-MAR

**REGION: ALL** 

12.17 SIZWE TAXI RANK NEWCASTLE INTO VOORTREKKER STREET, TURN LEFT INTO KIRKLAND STREET LEFT INTO ALLEN STREET INTO N11 R23 VOLKRUS UNTIL PIENAAR STREET, THEN LEFT INTO R23 AGAIN PASSING GREYLINGSTAD, TURN RIGHT INTO R51 PASSING BALFOUR NIGEL UP TO SPRINGS INTO SECOND STREET THEN TO LONG DISTANCE TAXI AT MODEL TRANSFER CENTRE AND RETURN ON THE SAME ROUTE.NO PICKING UP EN ROUTE ON FORWARD JOURNEY NO PICKING UP OR DROPPING OFF EN ROUTE ON RETURN JOURNEY.

	transpo Department: Transport Province of K			GAZETTE LGKZNG63-2017- MAR REGION: ALL
1)	Application Number: APP00	050423	2)	Gazette Number: LGKZNG63-2017-MAR
3)	Applicant: IN MQADI ID NO. 7512135889084 Association: ST WENDOLIN OWNERS ASS.	IS KLAARWATER TAXI	4)	Applicant Address: 25803 DINGISWAYO PLACE LUGANDA 3610
5)	Existing Licence Holder: Bi ID NO. 5110180216089	MABHIDA	6)	<b>Existing Licence Holder Address:</b> KLAARWATER UGANDA QUETTER AREA, PINETOWN KWA ZULU NATAL KWA-ZULU NATAL 3610
7)	Type of application: DECEA OPERATING LICENCE	SED TRANSFER AND NEW	8)	Operating Licence Number: LKNKZN0124598
9)	Vehicle Type: MINIBUS TAX	1	10)	1 X 9-16 (SEATED) + 0 (STANDING)
11)	Region: DURBAN WEST			
12.1	ST WENDOLINS TO DUF	BAN		
	RIGHT INTO N3 TURN LI SERVICE ROAD BEHIND RETURN. 2.2 FROM ST WENDOLIN M1 (RICHMOND ROAD) STREET TURN RIGHT IN STREET, TURN LEFT IN	EFT INTO OLD DUCHT ROA ENGLISH MARKET, RIGHT IS TAXI RANK ALONG KLAA FURN RIGHT INTO N3 TURN ITO SOLDIERS WAY, RIGHT FO LEOPOLD STREET, LEF	D, TUR INTO V ARWAT I LEFT INTO T MARI	RN RIGHT INTO M1 (RICHMOND ROAD) TURN RN RIGHT INTO MARKET ROAD, RIGHT INTO WARWICK AVENUE RANK NO.107 AND ER ROAD TO KLAARWATER, TURN LEFT INTO INTO OLD DUTCH ROAD, JOINING ALICE PINE STREET, TURN RIGHT INTO RUSSEL KET ROAD, RIGHT SERVICE ROAD TO ENGLISH AND BACK TO KLAARWATER AND ST
	LEFT INTO INTAKE ROA RIGHT MARKET ROAD, PLACE PROCEED TO TA 2.4 FROM ST WENDOLIN RIGHT INTO THORNTRE HANS DETTMAN HIGHW RIGHT INTO STAPLETO	IS TAXI RANK ALONG KLAA D, TURN LEFT M1 TURN RI RIGHT SERVICE ROAD BEH IXI RANK NO.107 AND BAC IS TAXI RANK TO WELBED E AVENUE JOINING SAVAN AY (M34) INTO LIMPUS RO N ROAD, TURN RIGHT M13,	GHT IN IIND EN K TO LU ATCH V INA DR AD, LEI TURN	TER ROAD, DERMAT ROAD TO LUGANDA, TURN ITO N3, TURN LEFT INTO OLD DUTCH ROAD, NGLISH MARKET, TURN LEFT INTO WARWICK UGANDA AND ST WENDOLINS TAXI RANK. WEST INTO DERMAT ROAD TO LUGANDA TURN RIVE, TURN RIGHT INTO M1, TURN LEFT INTO FT INTO (M5) UNDERWOOD ROAD, TURN LEFT INTO N3, TURN LEFT INTO OLD DUTCH HIND ENGLISH MARKET, RIGHT INTO WARWICK
	AVENUE TAXI RANK NO	.107 AND BACK TO WELBE	DATCH	WEST AND ST WENDOLINS TAXI RANK.
12.2	THORNTREE AVENUE J LEFT INTO SOUTH COA STREET, TURN LEFT IN DURBAN, TURN LEFT IN	OINING SAVANNA DRIVE, T ST ROAD (R102) TURN LEF FO BALFOUR ROAD INTO J.	URN R T INTO ACOBS RIGHT	ST INTO DERMAR ROAD TURN RIGHT INTO RIGHT INTO M1 (HIGGINSON HIGHWAY), TURN 9 BARRIER LANE, TURN LEFT INTO QUALITY 8 ROAD, TURN RIGHT INTO M4 PROCEED TO INTO WARWICK AVENUE TAXI RANK NO.107 XI RANK.
12.3	ST WENDOLINS TO ISIP	INGO		
	THORNTREE AVENUE J LEFT INTO SOUTH COA	OINING SAVANNA DRIVE, T ST ROAD (R102) TURN LEF T ALEXANDER AVENUE IN	urn r T into	ST INTO DERMAT ROAD TURN RIGHT INTO RIGHT INTO M1 (HIGGINSON HIGHWAY), TURN PRINCE MCWAYIZENI DRIVE, LEFT INTO OLD KI RANK AND BACK TO WELBEDATCH WEST



	transport         Department:         Transport         Province of KwaZulu-Natal		GAZETTE LGKZNG63-2017- MAR REGION: ALL	
1)	Application Number: APP0086271	2)	Gazette Number: LGKZNG63-2017-MAR	
3)	Applicant: LN QWABE ID NO. 8511266033081 Association: KLIPRIVER TAXI ASSOCIATION	4)	Applicant Address: P.O BOX 1021 EZAKHENI 3381	
5)	Existing Licence Holder: SP QWABE ID NO. 7605125396084	6)	Existing Licence Holder Address: PO BOX 1021 EZAKHENI KWAZULU NATAL KWA-ZULU NATAL 3381	
7)	Type of application: DECEASED TRANSFER AND NEW OPERATING LICENCE	8)	Operating Licence Number: LKNKZN0126074	
9)	Vehicle Type: MINIBUS	10)	1 X 15 (SEATED) + 0 (STANDING)	
11) 12.1	Region: UTHUKELA			
	Inbound: From approved Taxi Rank at Section 'E' Supermarket, Chief Luthuli Street turn right into Moses Mabida Street, turn left into P333 Road, turn right into Pieters Road, turn LEFT TO Helpmekaar Road, Danskraal load and offload, procedd to Helpmekaar Road, turn left into Newcastle Road and turn left into Thompson Road, Illing Road load and offload, turn right into Alfred Street, turn left into Crawshaw Road into Lyell Street turn left into Lyell Street, Alternatively, proceed along Alfred Street turn left into Murchison Street offload along Murchison and turn left into King Steed and left into Lyell Street and turn right into Lyell Street Taxi Rank. Outbound: From Illing Road Tax Rank, turn right into Alfred Street, turn right into Newcastle Road N11, turn left into Driefontein Road, turn left into D287 Road along D287 offload and load, turn left or right into Esidakeni Burford Taxi Rank. NB: Load and Offload at approved areas only.			
	From approved Taxi Rank in Lyell Street Taxi Rank, turr Lyell Street into Crawshaw Road into Newcastle Road a proceed along Helpmekaar Road and turn right into Piet Mabida Road, turn left into Chief Luthuli Street proceed	long N er's Ro	lewcastle road turn right Helpmekaar Road and bad, turn left into P333 Road, turn right into Moses	
12.2	9.EZAKHENI "E" SECTION TO PIETERS INDUSTRIAL	AREA		
	Inbound From Section 'E' Supermarket, Chief Luthuli Street turn along Moses Madiba, turn right into Rholihlanhla Road, a OR From Section "E" Supermarket, Chief Albert Luthuli Stre Madiba Street, turn left into P333 Road, along P333 Roa	along I et, turr	Rholihlanhla into Pieters Industrial Area.	



12.3

# transport

Department: Transport **Province of KwaZulu-Natal** 

# GAZETTE

MAR REGION: ALL

### CONDITIONS/RESTRICTIONS

1. Passengers may be picked up and/or set down only at designated Taxi Rank or Taxi Stop, which shall exclude Bus Stops.

2. On the inbound trip to Durban, Newcastle, Dundee, Colenso, Greytown no passengers may be picked up enroute from leaving the magisterial of Klipriver until reaching the destination rank.

3. On the return trip to KKlipriver, no passengers may be set down until reaching the Magisterial District of Klipriver.

4. Entry or ranking on private property is not permitted without permission of the Landlord, a copy of which must be supplied to the Board before issue operating licence.

5. Without having entered into an agreement with other operators on a common route, as contemplated by section 88 (2) (B) of Act 22 of 2000, the picking up or setting down of passengers on such route is not permitted. A copy of such agreement must be supplied to the Board.

6. At ranks, whether on -street or off-street, only the taxis that can be accommodated in the demarcated area may occupy the rank, excess vehicles must hold elsewhere at designated holding areas.

7. Rank permits or letters of authority must be produced in respect of all ranks in municipal arrears, in particular major towns and cities.

8. The allocation of any route or portion of a route is subject to the condition that it has been approved and allocated in good faith and that such route will be invalid should it transpire that the route or portion thereof will, or has caused conflict due to it having been approved based on incorrect or false information supplied to the Board or as a result of an error. In such instance the operating licence must be returned to the Board for correction.

9. The vehicle must be covered by motor vehicle insurance as well as personal liability insurance.

		<b>transport</b> Department: Transport Province of KwaZulu-Natal		GAZETTE LGKZNG63-2017- MAR REGION: ALL
1)	Application N	Jumber: APP0086003	2)	Gazette Number: LGKZNG63-2017-MAR
	Applicant: AF	P DLADLA 10417086 OSIZWENI UTRECHT B.TAXI	4)	Applicant Address: P.O 1737 NEWCASTLE 2940
5)	Existing Lice ID NO. 60052	nce Holder: SRB DLADLA 15928089	6)	Existing Licence Holder Address: P O BOX 621 OSIZWENI 2940
7)	Type of appli OPERATING	cation: DECEASED TRANSFER AND NEW LICENCE	8)	Operating Licence Number: LGKZN0103000303
9)	Vehicle Type	: MINIBUS TAXI	10)	1 X 9-16 (SEATED) + 0 (STANDING)
11)	Region: AMA	JUBA		
12.1	STREET, I VAN ECK DRAKENS	RIGHT INTO DRAKENSBERG, LEFT INTO T STREET, LEFT INTO AQUAMARINE STREE BERG STREET, LEFT INTO VICTORIA ROA	ÚGEL T, RIG D, RIG	GHT INTO ALLEN STREET TAXI RANK
12.2	FROM NEWCASTLE TAXI RANK, LEFT INTO KIRKLAND RIGHT ALLEN STREET LEFT MR483 RIGHT R34 LEFT R33 LEFT TO R33 VRYHEID TAXI RANK AND RETURN.			
12.3	FROM NEWCASTLE TAXI RANK, LEFT KIRKLAND, RIGHT ALLEN STREET, RIGHT N11, LEFT N3, LEFT INTO ALICE STREET LEFT INTO ALBERT STREET RIGHT TO UMGENI ROAD DURBAN TAXI RANK AND RETURN.			
12.4				
12.5	FROM NEWCASTLE TAXI RANK, LEFT KIRKLAND RIGHT ALLEN STREET RIGHT N11 LEFT R621 LEFT R68 TO DUNDEE TAXI RANK AND RETURN.			
12.6		RECHT TAXI RANK INTO R34, INTO MR483 EKKER STREET TO TERMINAS STREET TA		
12.7	LEFT OAK	WCASTLE TAXI RANK TERMINUS STREET, S STREET (ARBOR PARK), LEFT ALBERT W D TO TAXI RANK.		KIRKLAND STREET, RIGHT ALLEN STREET, LS, RIGHT HARDWICK, LEFT ALLEN, LEFT
12.8	ONTO HA	WCASTLE TAXI RANK, RIGHT INTO SUTHE THORN STREET, LEFT PANORAMA DRIVE, EET, INTO HOSPITAL STREET, LEFT INTO AXI RANK NEWCASTLE AND RETURN.	LEFT	D STREET, RIGHT INTO KIRKLAND STREET, BOUNDRY ROAD (LENNOXTON), RIGHT INTO ERLAND STREET, RIGHT INTO TERMINUS
12.9	MR483, LE	,	TREE	OAD, ONTO P296 STREET; TURN LEFT INTO T, LEFT INTO KIRKLAND STREET, RIGHT INTO TAXI RANK NEWCASTLE AND RETURN.
12.1	RIGHT IN		STREE	33, RIGHT INTO ALBERT WESSELS STREET, ET, RIGHT INTO VOORTREKKER STREET TO N.
12.1	RIGHT IN	BANE SCHOOL, BLAAUBOSCH ONTO P209 TO ALLEN STREET, LEFT INTO KIRKLAND, TAXI RANK NEWCASTLE AND RETURN.		T INTO P296, LEFT MR483, LEFT INTO N11, T INTO VOORTREKKER STREET TO TERMINUS
12.1	2 FROM OS RETURN.	IZWENI TAXI RANK, RIGHT INTO MR483, LI	EFTR	34, RIGHT TO UTRECHT TAXI RANK AND
12.1	OD38 STF P296 STR HARDWIC	REET, TURN LEFT INTO OSIZ5 STREET, TU EET, TURN LEFT INTO MR483, RIGHT INTC CK STREET, LEFT INTO HARDING STREET,	RN RI Albe Righ	RM, ONTO OSIZ9 STREET, TURN LEFT INTO GHT INTO OSIZ2 STREET, TURN LEFT INTO ERT WESSELS STREET, TURN RIGHT INTO T INTO ALLEN STREET, LEFT INTO KIRKLAND NUS STREET TAXI RANK NEWCASTLE AND
12.1	WESSELS STREET, I	STREET, RIGHT INTO HARDWICK STREE	T, LEF	HT INTO MR483, TURN RIGHT INTO ALBERT T INTO HARDING STREET, RIGHT INTO ALLEN DRTREKKER STREET, RIGHT INTO TERMINUS

	transport         Department:         Transport         Province of KwaZulu-Natal	GAZETTE LGKZNG63-2017- MAR REGION: ALL
12.15	FROM JAKALASPAN, ENYONINI CHURCH ALONG MR483, LEFT INT STREET, INTO KIRKLAND STREET, RIGHT INTO VOORTREKKER S STREET TAXI RANK NEWCASTLE AND RETURN.	
12.16	FROM OSIZWENI POST OFFICE ALONG OSIZ3 STREET, TURN LEF INTO OB2 STREET, TURN LEFT INTO OSIZ1 STREET, TURN LEFT II MR483, LEFT INTO N11, TURN RIGHT INTO ALLEN STREET, LEFT II VOORTREKKER STREET TO TERMINUS STREET TAXI RANK NEW	NTO OSIZ1 STREET, TURN LEFT INTO NTO KIRKLAND STREET, RIGHT INTO
12.17	FROM DICKS FARM IN OSIZWENI ALONG MR483, TURN RIGHT INT RIGHT INTO HARDWICK STREET, TURN LEFT INTO HARDING STRI LEFT INTO KIRKLAND STREET, RIGHT INTO VOORTREKKER STRE TAXI RANK NEWCASTLE AND RETURN	EET, RIGHT INTO ALLEN STREET,
12.18	FROM UMNDOZO VILLAGE MR483, TURN LEFT INTO N11 ROAD RI KIRKLAND STREET, RIGHT INTO VOORTREKKER STREET, RIGHT NEWCASTLE AND RETURN.	
12.19	FROM OSIZWENI TOP RANK P209 ROAD TO KWA-MDAKANE TAXI	RANK AND RETURN.
12.20	FROM OSIZWENI TOWNSHIP ALL UNITS TO MADADENI TOWNSHIF	PALL SECTIONS AND RETURN.
12.21	FROM OSIZWENI TOP RANK P209, ONTO P296 STREET, TURN LEF RIGHT INTO ALLEN STREET, INTO KIRKLAND STREET, RIGHT INTO TERMINUS STREET TAXI RANK NEWCASTLE AND RETURN.	
12.22	FROM OSIZWENI HIGH SCHOOL OE27 STREET, TURN RIGHT OE1 RIGHT INTO P209 ROAD, ONTO P296 STREET, TURN LEFT INTO M STREET, TURN RIGHT INTO ALLEN STREET, LEFT INTO KIRKLAND VOORTREKKER STREET, RIGHT TO TERMINUS STREET TAXI RAN	R483, RIGHT INTO ALBERT WESSELS STREET, RIGHT INTO
12.23	FROM BOB SHOPPING CENTRE OSIZ8 STREET, TURN RIGHT OD1 LEFT INTO OD38 STREET, RIGHT INTO OSIZ8 STREET, LEFT OSIZ STREET, TURN LEFT INTO MR483, LEFT INTO N11 ROAD, TURN RI STREET, RIGHT INTO VOORTREKKER STREET, TURN RIGHT TO T NEWCASTLE AND RETURN.	7 STREET, TURN RIGHT OSIZ5 GHT INTO ALLEN STREET, KIRKLAND
12.24	FROM MAKHANYA TAXI RANK IN OSIZWENI ALONG OA75, TURN R OSIZ1, TURN LEFT INTO MR483, TURN RIGHT INTO ALBERT WESS HARDWICK STREET, LEFT INTO HARDING STREET, RIGHT INTO A STREET, RIGHT INTO VOORTREKKER STREET TO TERMINUS STR RETURN.	ELS STREET, TURN RIGHT INTO LLEN STREET, LEFT INTO KIRKLAND
12.25	FROM OSIZWENI TAXI RANK OB1 STREET, TURN LEFT INTO MR48 STREET, RIGHT INTO HARDWICK, LEFT INTO HARDING STREET, F INTO KIRKLAND STREET, RIGHT INTO VOORTREKKER STREET, R RANK NEWCASTLE AND RETURN.	RIGHT INTO ALLEN STREET, LEFT
12.26	FROM MAKHANYA TAXI RANK IN OSIZWENI ALONG OA75 STREET TURN RIGHT INTO OA1 STREET, TURN LEFT OSIZ3 STREET, TURN RIGHT INTO OB2 STREET, TURN LEFT INTO OSIZ1 STREET, TURN ALBERT WESSELS STREET, TURN RIGHT INTO HARDWICK STREE STREET, RIGHT INTO ALLEN STREET, LEFT INTO KIRKLAND STRE STREET TO TERMINUS STREET TAXI RANK NEWCASTLE AND RET	N RIGHT INTO OB77 STREET, TURN LEFT INTO MR483, TURN RIGHT INTO ET, TURN LEFT INTO HARDING ET, RIGHT INTO VOORTREKKER
12.27	FROM RAMLAAN STORE, MAFAHLAWANA VILLAGE ALONG P209 R INTO MR483, TURN RIGHT INTO ALBERT WESSELS STREET, RIGH INTO HARDING STREET, RIGHT INTO ALLEN STREET, LEFT INTO F VOORTREKKER STREET TO TERMINUS STREET TAXI RANK NEW(	IT INTO HARDWICK STREET, LEFT KIRKLAND STREET, RIGHT INTO
12.28	FROM BOB SHOPPING CENTRE IN OSIZWENI ALONG OSIZ8 STRE OSIZ9 STREET, ONTO OSIZ7 STREET, TURN RIGHT OSIZ5 STREET RIGHT INTO N11 STREET, TURN LEFT INTO ALBERT WESSELS ST LEFT INTO KIRKLAND STREET, RIGHT INTO VOORTREKKER STRE TAXI RANK NEWCASTLE AND RETURN	I, TURN LEFT INTO MR483, TURN REET, RIGHT INTO ALLEN STREET,
12.29	FROM GOOD HOPE SUPERMARKET, BLAAUBOSCH BRS, TURN IN RIGHT INTO ALBERT WESSELS, TURN RIGHT INTO HARDWICK ST INTO ALLEN STREET, INTO KIRKLAND, RIGHT INTO VOORTREKKE STREET TAXI RANK NEWCASTLE AND RETURN	REET, LEFT INTO HARDING STREET,



## MUNICIPAL NOTICES • MUNISIPALE KENNISGEWINGS

### **MUNICIPAL NOTICE 33 OF 2017**



UMDONI MUNICIPALITY "THE J.E.W.E.L OF THE SOUTH COAST"

MUNICIPAL NOTICE NO: 36 / 2017

### PUBLIC NOTICE TO ALL PROPERTY OWNERS CALLING FOR INSPECTION OF NEW GENERAL VALUATION ROLL EFFECTIVE 1 JULY 2017

A notice is to be served to each owner under the requirements of Section 49 (1) (c) and Section 78(2) of the Municipal Property Rates Act, 2004 (Act No. 6 of 2004). The purpose of the notice is to advise you of the valuation placed on your property as determined during the General Valuation. Municipal Notice No 36 / 2017 is the official notice advising you of your rights to view the general valuation and the process to follow to submit an objection.

All those Property Owners who have not supplied us with their postal address or notified us of their change of address are advised that should they not submit their objections by the closing date of 31 May 2017, Council will not be held liable.

The General Valuation Roll will be open for inspection from **30 March 2017**. The Valuation Roll can be inspected at the Scottburgh Municipal Offices and will also be available on the Umdoni Municipality website <u>www.umdoni.gov.za</u> and libraries.

Should you require assistance with the completion and submission of objection forms please contact the Rates Department, should you wish to complete and submit your objection form without assistance the objection forms are available on the website <u>www.umdonl.gov.za</u>.

The Municipality will furnish each person liable for the payment of rates with a written account in terms of Section 27(1) of the Act. In terms of section 27(2) a person is liable for payment of rates whether or not that person has received a written account in terms of 27(1). If a person has not received a written account, that person must make the necessary enquiries from the municipality.

For enquiries please contact the Rates Section on 039 976 1202.

X S LUTHULI MUNICIPAL MANAGER

This gazette is also available free online at www.gpwonline.co.za

Printed by and obtainable from the Government Printer, Bosman Street, Private Bag X85, Pretoria, 0001. Contact Centre Tel: 012-748 6200. eMail: info.egazette@gpw.gov.za Publications: Tel: (012) 748 6053, 748 6061, 748 6065