

KwaZulu-Natal Province KwaZulu-Natal Provinsie

ISIFUNDAZWE SAKWAZULU-NATALI


Provincial Gazette • Provinsiale Koerant • Igazethi Yesifundazwe

(Registered at the post office as a newspaper) • (As 'n nuusblad by die poskantoor geregistreer) (Irejistiwee njengephephandaba eposihhovisi)

PIETERMARITZBURG

Vol. 11

13 APRIL 2017 13 APRIL 2017 13 KUMBASA 2017 No. 1812



IMPORTANT NOTICE:

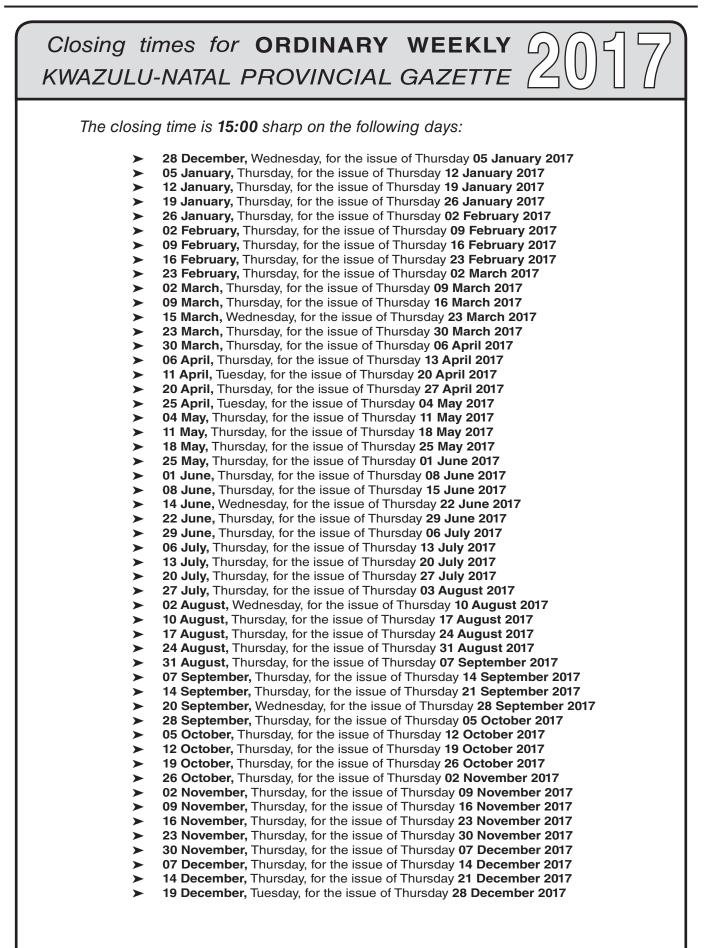
THE GOVERNMENT PRINTING WORKS WILL NOT BE HELD RESPONSIBLE FOR ANY ERRORS THAT MIGHT OCCUR DUE TO THE SUBMISSION OF INCOMPLETE / INCORRECT / ILLEGIBLE COPY.

NO FUTURE QUERIES WILL BE HANDLED IN CONNECTION WITH THE ABOVE.

CONTENTS

		Gazette No.	Page No.
17	Road Carrier Permits: KwaZulu-Natal	1812	11
	MUNICIPAL NOTICES • MUNISIPALE KENNISGEWINGS		
36	Endumeni Municipality: General Valuation Roll for 2017-2022: Public notice calling for inspection of General Valuation Roll and lodging of objections	1812	119
36	Endumeni Munisipaliteit: Algemene Waardasierol 2017-2022: Openbare kennisgewing met beroep op inspek van Algemene Waardasielys en indien besware	sie 1812	120

No. 1812 3



LIST OF TARIFF RATES FOR PUBLICATION OF NOTICES COMMENCEMENT: 1 APRIL 2016

NATIONAL AND PROVINCIAL

Notice sizes for National, Provincial & Tender gazettes 1/4, 2/4, 3/4, 4/4 per page. Notices submitted will be charged at R1000 per full page, pro-rated based on the above categories.

Pricing for National, Provincial - Variable Priced Notices					
Notice Type	Page Space	New Price (R)			
Ordinary National, Provincial	1/4 - Quarter Page	250.00			
Ordinary National, Provincial	2/4 - Half Page	500.00			
Ordinary National, Provincial	3/4 - Three Quarter Page	750.00			
Ordinary National, Provincial	4/4 - Full Page	1000.00			

EXTRA-ORDINARY

All Extra-ordinary National and Provincial gazette notices are non-standard notices and attract a variable price based on the number of pages submitted.

The pricing structure for National and Provincial notices which are submitted as **Extra ordinary submissions** will be charged at **R3000** per page.

The **Government Printing Works** (**GPW**) has established rules for submitting notices in line with its electronic notice processing system, which requires the use of electronic *Adobe* Forms. Please ensure that you adhere to these guidelines when completing and submitting your notice submission.

CLOSING TIMES FOR ACCEPTANCE OF NOTICES

- 1. The *Government Gazette* and *Government Tender Bulletin* are weekly publications that are published on Fridays and the closing time for the acceptance of notices is strictly applied according to the scheduled time for each gazette.
- 2. Please refer to the Submission Notice Deadline schedule in the table below. This schedule is also published online on the Government Printing works website <u>www.gpwonline.co.za</u>

All re-submissions will be subject to the standard cut-off times. **All notices received after the closing time will be rejected**.

Government Gazette Type	Publication Frequency	Publication Date	Submission Deadline	Cancellations Deadline
National Gazette	Weekly	Friday	Friday 15h00 for next Friday	Tuesday, 12h00 - 3 days prior to publication
Regulation Gazette	Weekly	Friday	Friday 15h00, to be published the following Friday	Tuesday, 12h00 - 3 days prior to publication
Petrol Price Gazette	As required	First Wednesday of the month	One week before publication	3 days prior to publication
Road Carrier Permits	Weekly	Friday	Thursday 15h00, to be published the following Friday	3 days prior to publication
Unclaimed Monies (justice, labour or lawyers)	January / As required 2 per year	Any	15 January / As required	3 days prior to publication
Parliament (acts, white paper, green paper)	As required	Any		3 days prior to publication
Manuals	As required	Any	None	None
State of Budget (National Treasury)	Monthly	Any	7 days prior to publication	3 days prior to publication
Legal Gazettes A, B and C	Weekly	Friday	One week before publication	Tuesday, 12h00 - 3 days prior to publication
Tender Bulletin	Weekly	Friday	Friday 15h00 for next Friday	Tuesday, 12h00 - 3 days prior to publication
Gauteng	Weekly	Wednesday	Two weeks before publication	3 days after submission deadline
Eastern Cape	Weekly	Monday	One week before publication	3 days prior to publication
Northern Cape	Weekly	Monday	One week before publication	3 days prior to publication
North West	Weekly	Tuesday	One week before publication	3 days prior to publication
KwaZulu-Natal	Weekly	Thursday	One week before publication	3 days prior to publication
Limpopo	Weekly	Friday	One week before publication	3 days prior to publication
Mpumalanga	Weekly	Friday	One week before publication	3 days prior to publication
Gauteng Liquor License Gazette	Monthly	Wednesday before the First Friday of the month	Two weeks before publication	3 days after submission deadline
Northern Cape Liquor License Gazette	Monthly	First Friday of the month	Two weeks before publication	3 days after submission deadline
National Liquor License Gazette	Monthly	First Friday of the month	Two weeks before publication	3 days after submission deadline
Mpumalanga Liquor License Gazette	2 per month	Second & Fourth Friday	One week before	3 days prior to publication

EXTRAORDINARY GAZETTES

3. *Extraordinary Gazettes* can have only one publication date. If multiple publications of an *Extraordinary Gazette* are required, a separate Z95/Z95Prov *Adobe* Forms for each publication date must be submitted.

NOTICE SUBMISSION PROCESS

- 4. Download the latest *Adobe* form, for the relevant notice to be placed, from the **Government Printing Works** website <u>www.gpwonline.co.za</u>.
- 5. The Adobe form needs to be completed electronically using Adobe Acrobat / Acrobat Reader. Only electronically completed Adobe forms will be accepted. No printed, handwritten and/or scanned Adobe forms will be accepted.
- 6. The completed electronic *Adobe* form has to be submitted via email to <u>submit.egazette@gpw.gov.za</u>. The form needs to be submitted in its original electronic *Adobe* format to enable the system to extract the completed information from the form for placement in the publication.
- 7. Every notice submitted **must** be accompanied by an official **GPW** quotation. This must be obtained from the *eGazette* Contact Centre.
- 8. Each notice submission should be sent as a single email. The email **must** contain **all documentation relating to a particular notice submission**.
 - 8.1. Each of the following documents must be attached to the email as a separate attachment:
 - 8.1.1. An electronically completed Adobe form, specific to the type of notice that is to be placed.
 - 8.1.1.1. For National *Government Gazette* or *Provincial Gazette* notices, the notices must be accompanied by an electronic Z95 or Z95Prov *Adobe* form
 - 8.1.1.2. The notice content (body copy) **MUST** be a separate attachment.
 - 8.1.2. A copy of the official **Government Printing Works** quotation you received for your notice . (*Please see Quotation section below for further details*)
 - 8.1.3. A valid and legible Proof of Payment / Purchase Order: **Government Printing Works** account customer must include a copy of their Purchase Order. **Non-Government Printing Works** account customer needs to submit the proof of payment for the notice
 - 8.1.4. Where separate notice content is applicable (Z95, Z95 Prov and TForm 3, it should **also** be attached as a separate attachment. (*Please see the Copy Section below, for the specifications*).
 - 8.1.5. Any additional notice information if applicable.
- 9. The electronic *Adobe* form will be taken as the primary source for the notice information to be published. Instructions that are on the email body or covering letter that contradicts the notice form content will not be considered. The information submitted on the electronic *Adobe* form will be published as-is.
- 10. To avoid duplicated publication of the same notice and double billing, Please submit your notice ONLY ONCE.
- 11. Notices brought to **GPW** by "walk-in" customers on electronic media can only be submitted in *Adobe* electronic form format. All "walk-in" customers with notices that are not on electronic *Adobe* forms will be routed to the Contact Centre where they will be assisted to complete the forms in the required format.
- 12. Should a customer submit a bulk submission of hard copy notices delivered by a messenger on behalf of any organisation e.g. newspaper publisher, the messenger will be referred back to the sender as the submission does not adhere to the submission rules.

QUOTATIONS

- 13. Quotations are valid until the next tariff change.
 - 13.1. Take note: GPW's annual tariff increase takes place on 1 April therefore any quotations issued, accepted and submitted for publication up to 31 March will keep the old tariff. For notices to be published from 1 April, a quotation must be obtained from GPW with the new tariffs. Where a tariff increase is implemented during the year, GPW endeavours to provide customers with 30 days' notice of such changes.
- 14. Each quotation has a unique number.
- 15. Form Content notices must be emailed to the eGazette Contact Centre for a quotation.
 - 15.1. The *Adobe* form supplied is uploaded by the Contact Centre Agent and the system automatically calculates the cost of your notice based on the layout/format of the content supplied.
 - 15.2. It is critical that these *Adobe* Forms are completed correctly and adhere to the guidelines as stipulated by **GPW**.

16. APPLICABLE ONLY TO GPW ACCOUNT HOLDERS:

- 16.1. GPW Account Customers must provide a valid GPW account number to obtain a quotation.
- 16.2. Accounts for **GPW** account customers **must** be active with sufficient credit to transact with **GPW** to submit notices.
 - 16.2.1. If you are unsure about or need to resolve the status of your account, please contact the GPW Finance Department prior to submitting your notices. (If the account status is not resolved prior to submission of your notice, the notice will be failed during the process).

17. APPLICABLE ONLY TO CASH CUSTOMERS:

- 17.1. Cash customers doing **bulk payments** must use a **single email address** in order to use the **same proof of payment** for submitting multiple notices.
- 18. The responsibility lies with you, the customer, to ensure that the payment made for your notice(s) to be published is sufficient to cover the cost of the notice(s).
- 19. Each quotation will be associated with one proof of payment / purchase order / cash receipt.
 - 19.1. This means that the quotation number can only be used once to make a payment.

COPY (SEPARATE NOTICE CONTENT DOCUMENT)

- 20. Where the copy is part of a separate attachment document for Z95, Z95Prov and TForm03
 - 20.1. Copy of notices must be supplied in a separate document and may not constitute part of any covering letter, purchase order, proof of payment or other attached documents.

The content document should contain only one notice. (You may include the different translations of the same notice in the same document).

20.2. The notice should be set on an A4 page, with margins and fonts set as follows:

Page size = A4 Portrait with page margins: Top = 40mm, LH/RH = 16mm, Bottom = 40mm; Use font size: Arial or Helvetica 10pt with 11pt line spacing;

Page size = A4 Landscape with page margins: Top = 16mm, LH/RH = 40mm, Bottom = 16mm; Use font size: Arial or Helvetica 10pt with 11pt line spacing;

CANCELLATIONS

- 21. Cancellation of notice submissions are accepted by GPW according to the deadlines stated in the table above in point 2. Non-compliance to these deadlines will result in your request being failed. Please pay special attention to the different deadlines for each gazette. Please note that any notices cancelled after the cancellation deadline will be published and charged at full cost.
- 22. Requests for cancellation must be sent by the original sender of the notice and must accompanied by the relevant notice reference number (N-) in the email body.

AMENDMENTS TO NOTICES

23. With effect from 01 October 2015, **GPW** will not longer accept amendments to notices. The cancellation process will need to be followed according to the deadline and a new notice submitted thereafter for the next available publication date.

REJECTIONS

- 24. All notices not meeting the submission rules will be rejected to the customer to be corrected and resubmitted. Assistance will be available through the Contact Centre should help be required when completing the forms. (012-748 6200 or email info.egazette@gpw.gov.za). Reasons for rejections include the following:
 - 24.1. Incorrectly completed forms and notices submitted in the wrong format, will be rejected.
 - 24.2. Any notice submissions not on the correct Adobe electronic form, will be rejected.
 - 24.3. Any notice submissions not accompanied by the proof of payment / purchase order will be rejected and the notice will not be processed.
 - 24.4. Any submissions or re-submissions that miss the submission cut-off times will be rejected to the customer. The Notice needs to be re-submitted with a new publication date.

APPROVAL OF NOTICES

- 25. Any notices other than legal notices are subject to the approval of the Government Printer, who may refuse acceptance or further publication of any notice.
- 26. No amendments will be accepted in respect to separate notice content that was sent with a Z95 or Z95Prov notice submissions. The copy of notice in layout format (previously known as proof-out) is only provided where requested, for Advertiser to see the notice in final Gazette layout. Should they find that the information submitted was incorrect, they should request for a notice cancellation and resubmit the corrected notice, subject to standard submission deadlines. The cancellation is also subject to the stages in the publishing process, i.e. If cancellation is received when production (printing process) has commenced, then the notice cannot be cancelled.

GOVERNMENT PRINTER INDEMNIFIED AGAINST LIABILITY

- 27. The Government Printer will assume no liability in respect of-
 - 27.1. any delay in the publication of a notice or publication of such notice on any date other than that stipulated by the advertiser;
 - 27.2. erroneous classification of a notice, or the placement of such notice in any section or under any heading other than the section or heading stipulated by the advertiser;
 - 27.3. any editing, revision, omission, typographical errors or errors resulting from faint or indistinct copy.

LIABILITY OF ADVERTISER

28. Advertisers will be held liable for any compensation and costs arising from any action which may be instituted against the Government Printer in consequence of the publication of any notice.

CUSTOMER INQUIRIES

Many of our customers request immediate feedback/confirmation of notice placement in the gazette from our Contact Centre once they have submitted their notice – While **GPW** deems it one of their highest priorities and responsibilities to provide customers with this requested feedback and the best service at all times, we are only able to do so once we have started processing your notice submission.

GPW has a 2-working day turnaround time for processing notices received according to the business rules and deadline submissions.

Please keep this in mind when making inquiries about your notice submission at the Contact Centre.

- 29. Requests for information, quotations and inquiries must be sent to the Contact Centre ONLY.
- 30. Requests for Quotations (RFQs) should be received by the Contact Centre at least **2 working days** before the submission deadline for that specific publication.

PAYMENT OF COST

- 31. The Request for Quotation for placement of the notice should be sent to the Gazette Contact Centre as indicated above, prior to submission of notice for advertising.
- 32. Payment should then be made, or Purchase Order prepared based on the received quotation, prior to the submission of the notice for advertising as these documents i.e. proof of payment or Purchase order will be required as part of the notice submission, as indicated earlier.
- 33. Every proof of payment must have a valid **GPW** quotation number as a reference on the proof of payment document.
- 34. Where there is any doubt about the cost of publication of a notice, and in the case of copy, an enquiry, accompanied by the relevant copy, should be addressed to the Gazette Contact Centre, **Government Printing Works**, Private Bag X85, Pretoria, 0001 email: <u>info.egazette@gpw.gov.za</u> before publication.
- 35. Overpayment resulting from miscalculation on the part of the advertiser of the cost of publication of a notice will not be refunded, unless the advertiser furnishes adequate reasons why such miscalculation occurred. In the event of underpayments, the difference will be recovered from the advertiser, and future notice(s) will not be published until such time as the full cost of such publication has been duly paid in cash or electronic funds transfer into the **Government Printing Works** banking account.
- 36. In the event of a notice being cancelled, a refund will be made only if no cost regarding the placing of the notice has been incurred by the **Government Printing Works**.
- 37. The **Government Printing Works** reserves the right to levy an additional charge in cases where notices, the cost of which has been calculated in accordance with the List of Fixed Tariff Rates, are subsequently found to be excessively lengthy or to contain overmuch or complicated tabulation.

PROOF OF PUBLICATION

- 38. Copies of any of the *Government Gazette* or *Provincial Gazette* can be downloaded from the **Government Printing Works** website <u>www.gpwonline.co.za</u> free of charge, should a proof of publication be required.
- 39. Printed copies may be ordered from the Publications department at the ruling price. The **Government Printing Works** will assume no liability for any failure to post or for any delay in despatching of such *Government Gazette*(s).

GOVERNMENT PRINTING WORKS CONTACT INFORMATION

Physical Address:	Postal Address:	GPW Banking Details:
Government Printing Works	Private Bag X85	Bank: ABSA Bosman Street
149 Bosman Street	Pretoria	Account No.: 405 7114 016
Pretoria	0001	Branch Code: 632-005
For Gazette and Notice submissi	ons: Gazette Submissions:	E-mail: submit.egazette@gpw.gov.za
For queries and quotations, cont	act: Gazette Contact Centre:	E-mail: info.egazette@gpw.gov.za
		Tel: 012-748 6200
Contact person for subscribers:	Mrs M. Toka:	E-mail: subscriptions@gpw.gov.za
		Tel: 012-748-6066 / 6060 / 6058
		Fax: 012-323-9574

			transport			GAZETTE
3			Department: Transport			LGKZNG64-2017-
	AND NO.		Province of KwaZulu-Natal			MAR REGION: ALL
1)	Ар	plication N	lumber: APP0085508	2)	Gazette Number: LGP	KZNG64-2017-MAR
3)	ю	NO. 570200	I MHLUNGU 35617082 HLAHLINDLELA TAXI ASSOCIATION	4)	Applicant Address: P.O BOX 1337 EMONDLO 3105	
5)			nce Holder: NOT APPLICABLE PPLICABLE	6)	Existing Licence Hole NOT APPLICABLE	der Address:
7)	Ту	pe of appli	cation: NEW OPERATING LICENCE	8)	Operating Licence N	umber: NOTAVAILABLE
9)	Ve	hicle Type:	MINIBUS	10)	1 X 14 (SEATED) + 0	(STANDING)
<u> </u>	1) Region: ZULULAND					
12.1		FROM MV	UNYANE TAXI RANK TO VRYHEID			
	FROM MVUHYANE TAXI RANK JOIN P199, PROCEED TO THE INTERSECTION TO MEET P258 WHICH IS MONDLO, NQUTU ROAD, TURN RIGHT UNTIL YOU REACH EMONDLO, AT THE FOUR WAY STOP, TURN RIGHT AT GOBINSIMBI ROAD, TURN LEFT R14 TO VRYHEID INTO VRYHEID ROAD, INTO R34, TURN INTO CHURCH STREET, AND PROCEED INTO THE VRYHEID PLAZA TAXI RANK, PICK UP AND RETURN,					
12.2		OF NQUTU OSIZWEN	UNYANE TAXI RANK, JOIN P199, TURN LEF J TO BLOOD RIVER, PROCEED ALONG R34 I ROAD, TURN LEFT INTO N11 TURN LEFT PROCEED TO NEWCASTLE TAXI RANK ANI	1, ANE SHOR	PASS UTRECHT, TUP TLY AND TURN RIGH	RN LEFT INTO R37, INTO T INTO R84 INTO ALLEN
12.3		MONDLO, INTO R33,	UNYANE TAXI RANK, JOIN P199 AT THE IN AND PROCEED AND PASS NKANDE PASS TURN LEFT DUNDEE TAXI RANK AND PRO ND RETURN ALONG THE SAME ROUTE	GRAC	E INTO P54, TURN RI	GHT TO BLOODRIVER,
12.4		FROM MV	UNYANE TO NQUTU			
		TURN LEF	UNYANE TAXI RANK JOIN P199, AT THE IN T AND PROCEED TO NQUTU TAXI RANK, C IE SAME ROUTE.			
12.5		FROM MV	UNYANE TO JOHANESSBURG			
	FROM MVUNYANE TAXI RANK, JOIN P199 TO P258, TURN LEFT PROCEED AND JOIN NQUTU, BLOODRIVER ROAD, TURN RIGHT AND PASS BLOODRIVER TAKE R34, PASS UTRECHT, UNTIL YOU REACH N11, TURN RIGHT TO VOLKSRUST, USING R23, CONTINUE ON P4/6, THAT BECOMES P4/5, CONTINUE STANDERTON, TURN RIGHT USING P4/4 TO N3 TO HEIDELBERG, TURN TO VOSLOORUS TAXI RANK, OFF LOAD PASSENGERS AND PROCEED ALONG N3 AND PROCEED TO JOHANNESBURG TAXI RANK, OFF LOAD AND PICK UP AND RETURN ALONG THE SAME ROUTE.					
12.6		FROM MV	UNYANE TO DURBAN			
	FROM MNUVYANE TAXI RANK, JOIN P199 AT THE STOP SIGN, TURN RIGHT USING P258 AND PASS MONDLO, TURN RIGHT INTO R14 AND PASS VRYHEID INTO R34 AND PASS MELMOTH, TURN RIGHT INTO R34, PASS MELMOTH INTO R32 AND PASS ESHOWE INTO R20, PASS GINGINDLOVU INTO R23 INTO STANGER AND PASS INTO R15 INTO FREEWAY R28, OFF RAMP BALLITO, INTO UMGENI ROAD, PASS DURBAN STATION INTO SOLDIERS WAY, PROCEED TO BEREA MARKET AND INTO UNIVERSITY PARK TAXI RANK AND RETURN ALONG THE SAME ROUTE.					

		transport Department: Transport Province of KwaZulu-Natal		GAZETTE LGKZNG64-2017- MAR REGION: ALL
1)	Application	Number: APP0085510	2)	Gazette Number: LGKZNG64-2017-MAR
	Applicant: N ID NO. 7912	I P NGEMA	4)	Applicant Address: P O BOX 2570 EMONDLO, VRYHEID KWAZULU NATAL
5)		ence Holder: NOT APPLICABLE APPLICABLE	6)	3105 Existing Licence Holder Address: NOT APPLICABLE
7)	Type of app	lication: NEW OPERATING LICENCE	8)	Operating Licence Number: NOTAVAILABLE
9)	Vehicle Typ	e: MINIBUS	10)	1 X 14 (SEATED) + 0 (STANDING)
11)	Region: ZUL	ULAND		
12.1	FROM M	VUNYANE TAXI RANK TO VRYHEID		
	FROM MVUHYANE TAXI RANK JOIN P199, PROCEED TO THE INTERSECTION TO MEET P258 WHICH IS MONDLO, NQUTU ROAD, TURN RIGHT UNTIL YOU REACH EMONDLO, AT THE FOUR WAY STOP, TURN RIGHT AT GOBINSIMBI ROAD, TURN LEFT R14 TO VRYHEID INTO VRYHEID ROAD, INTO R34, TURN INTO CHURCH STREET, AND PROCEED INTO THE VRYHEID PLAZA TAXI RANK, PICK UP AND RETURN,			
12.2	OF NQU OSIZWEI	TU TO BLOOD RIVER, PROCEED ALONG R	34, ANI Γ SHOF	TO P258 TO MEET P54, AT THE INTERSECTION O PASS UTRECHT, TURN LEFT INTO R37, INTO RTLY AND TURN RIGHT INTO R84 INTO ALLEN FURN ALONG THE SAME ROUTE.
12.3	MONDLC INTO R33	, AND PROCEED AND PASS NKANDE PAS	S GRA	ECTION TURN LEFT INTO P258, TURN RIGHT CE INTO P54, TURN RIGHT TO BLOODRIVER, D TO, TURN TO THE RANK, OFF LOAD AND
12.4	FROM M TURN LE			ECTION, TURN RIGHT INTO P258 INTO R9, OAD AND PICK UP PASSENGERS AND RETURN
12.5	FROM M	VUNYANE TO JOHANESSBURG		
	BLOODR REACH N CONTINU TAXI RAN TAXI RAN	N11, TURN RIGHT TO VOLKSRUST, USING JE STANDERTON, TURN RIGHT USING P4/ NK, OFF LOAD PASSENGERS AND PROCE NK, OFF LOAD AND PICK UP AND RETURN	DDRIVE R23, C 4 TO N ED ALC	ER TAKE R34, PASS UTRECHT, UNTIL YOU ONTINUE ON P4/6, THAT BECOMES P4/5, 3 TO HEIDELBERG, TURN TO VOSLOORUS ONG N3 AND PROCEED TO JOHANNESBURG
12.6	FROM M MONDLC INTO R34 INTO STA PASS DL	4, PASS MELMOTH INTO R32 AND PASS ES ANGER AND PASS INTO R15 INTO FREEW	EID INT Showe Ay R28 Oceee	TO R34 AND PASS MELMOTH, TURN RIGHT E INTO R20, PASS GINGINDLOVU INTO R23 6, OFF RAMP BALLITO, INTO UMGENI ROAD, D TO BEREA MARKET AND INTO UNIVERSITY

			transport Department: Transport		GAZETTE LGKZNG64-2017- MAR
	and alk us	STOR.	Province of KwaZulu-Natal		REGION: ALL
1)	Ар	plication N	lumber: APP0085512	2)	Gazette Number: LGKZNG64-2017-MAR
3)	ĪD	NO . 45060	3T NTANZI 70565082 HLAHLINDLELA TAXI ASSOCIATION	4)	Applicant Address: P O BOX 160 NQUTHU KWAZULU-NATAL 3135
5)			nce Holder: NOT APPLICABLE APPLICABLE	6)	Existing Licence Holder Address: NOT APPLICABLE
7) Type of application: NEW OPERATING LICENCE 8) Operating Licence Number: NOTAVAILAB				Operating Licence Number: NOTAVAILABLE	
9)	Ve	hicle Type	: MINIBUS	10)	1 X 13 (SEATED) + 0 (STANDING)
11)	Re	gion: ZUL	JLAND		
12.1	12.1 FROM MVUNYANE TAXI RANK TO VRYHEID				
	FROM MVUHYANE TAXI RANK JOIN P199, PROCEED TO THE INTERSECTION TO MEET P258 WHICH IS MONDLO, NQUTU ROAD, TURN RIGHT UNTIL YOU REACH EMONDLO, AT THE FOUR WAY STOP, TURN RIGHT AT GOBINSIMBI ROAD, TURN LEFT R14 TO VRYHEID INTO VRYHEID ROAD, INTO R34, TURN INTO CHURCH STREET, AND PROCEED INTO THE VRYHEID PLAZA TAXI RANK, PICK UP AND RETURN,				
12.2	2	OF NQUT OSIZWEN	U TO BLOOD RIVER, PROCEED ALONG R3	4, ANI SHOF	O P258 TO MEET P54, AT THE INTERSECTION O PASS UTRECHT, TURN LEFT INTO R37, INTO RTLY AND TURN RIGHT INTO R84 INTO ALLEN TURN ALONG THE SAME ROUTE.
12.3		MONDLO, INTO R33	AND PROCEED AND PASS NKANDE PASS	GRA	ECTION TURN LEFT INTO P258, TURN RIGHT CE INTO P54, TURN RIGHT TO BLOODRIVER, D TO, TURN TO THE RANK, OFF LOAD AND
12.4	Ļ	FROM MV	UNYANE TO NQUTU		
		TURN LEF			ECTION, TURN RIGHT INTO P258 INTO R9, OAD AND PICK UP PASSENGERS AND RETURN
12.5	5	FROM MV	UNYANE TO JOHANESSBURG		
	FROM MVUNYANE TAXI RANK, JOIN P199 TO P258, TURN LEFT PROCEED AND JOIN NQUTU, BLOODRIVER ROAD, TURN RIGHT AND PASS BLOODRIVER TAKE R34, PASS UTRECHT, UNTIL YOU REACH N11, TURN RIGHT TO VOLKSRUST, USING R23, CONTINUE ON P4/6, THAT BECOMES P4/5, CONTINUE STANDERTON, TURN RIGHT USING P4/4 TO N3 TO HEIDELBERG, TURN TO VOSLOORUS TAXI RANK, OFF LOAD PASSENGERS AND PROCEED ALONG N3 AND PROCEED TO JOHANNESBURG TAXI RANK, OFF LOAD AND PICK UP AND RETURN ALONG THE SAME ROUTE.				
12.6					

S		transport Department:		GAZETTE
-		Transport Province of KwaZulu-Natal		MAR
				REGION: ALL
1)	Application	Number: APP0085513	2)	Gazette Number: LGKZNG64-2017-MAR
	ID NO. 5506	E MAGUBANE 105293089 : HLAHLINDLELA TAXI ASSOCIATION	4)	Applicant Address: P.O BOX 2068 EMONDLO 3105
5)		e nce Holder : NOT APPLICABLE APPLICABLE	6)	Existing Licence Holder Address: NOT APPLICABLE
7)	Type of appl	ication: NEW OPERATING LICENCE	8)	Operating Licence Number: NOTAVAILABLE
9)	Vehicle Type	e: MINIBUS	10)	1 X 15 (SEATED) + 0 (STANDING)
11)	11) Region: ZULULAND			
12.1	FROM M	/UNYANE TAXI RANK TO VRYHEID		
	FROM MVUHYANE TAXI RANK JOIN P199, PROCEED TO THE INTERSECTION TO MEET P258 WHICH IS MONDLO, NQUTU ROAD, TURN RIGHT UNTIL YOU REACH EMONDLO, AT THE FOUR WAY STOP, TURN RIGHT AT GOBINSIMBI ROAD, TURN LEFT R14 TO VRYHEID INTO VRYHEID ROAD, INTO R34, TURN INTO CHURCH STREET, AND PROCEED INTO THE VRYHEID PLAZA TAXI RANK, PICK UP AND RETURN,			
12.2	OF NQUT OSIZWEN	U TO BLOOD RIVER, PROCEED ALONG R3	34, ANI SHOF	TO P258 TO MEET P54, AT THE INTERSECTION O PASS UTRECHT, TURN LEFT INTO R37, INTO RTLY AND TURN RIGHT INTO R84 INTO ALLEN FURN ALONG THE SAME ROUTE.
12.3	MONDLO INTO R33	, AND PROCEED AND PASS NKANDE PASS	GRA	ECTION TURN LEFT INTO P258, TURN RIGHT CE INTO P54, TURN RIGHT TO BLOODRIVER, D TO, TURN TO THE RANK, OFF LOAD AND
12.4	FROM M	/UNYANE TO NQUTU		
	TURN LE			ECTION, TURN RIGHT INTO P258 INTO R9, OAD AND PICK UP PASSENGERS AND RETURN
12.5	FROM M	/UNYANE TO JOHANESSBURG		
	BLOODR REACH N CONTINL TAXI RAN TAXI RAN	I11, TURN RIGHT TO VOLKSRUST, USING F JE STANDERTON, TURN RIGHT USING P4/4 JK, OFF LOAD PASSENGERS AND PROCEE JK, OFF LOAD AND PICK UP AND RETURN J	DRIVE R23, C I TO N ED ALC	ER TAKE R34, PASS UTRECHT, UNTIL YOU ONTINUE ON P4/6, THAT BECOMES P4/5, 3 TO HEIDELBERG, TURN TO VOSLOORUS DNG N3 AND PROCEED TO JOHANNESBURG
12.6	FROM M	/UNYANE TO DURBAN		
	MONDLO INTO R34 INTO STA PASS DU	, PASS MELMOTH INTO R32 AND PASS ES ANGER AND PASS INTO R15 INTO FREEWA	EID IN1 HOWE Y R28 DCEED	TO R34 AND PASS MELMOTH, TURN RIGHT E INTO R20, PASS GINGINDLOVU INTO R23 6, OFF RAMP BALLITO, INTO UMGENI ROAD, D TO BEREA MARKET AND INTO UNIVERSITY

			transport Department: Transport Province of KwaZulu-Natal		GAZETTE LGKZNG64-2017- MAR REGION: ALL
1)	Appl	lication N	lumber: APP0085889	2)	Gazette Number: LGKZNG64-2017-MAR
3)		O. 81060 ociation:	NTSHANGASE 25703080 HLUHLUWE L.AND L.DIST. TAXI OWNERS	4)	Applicant Address: P O BOX 20 HLUHLUWE 3960
5)			nce Holder: NOT APPLICABLE APPLICABLE	6)	Existing Licence Holder Address: NOT APPLICABLE
7)	Туре	e of appli	cation: NEW OPERATING LICENCE	8)	Operating Licence Number: NOTAVAILABLE
·			: MINIBUS	10)	1 X 15 (SEATED) + 0 (STANDING)
11)	Regi	i on: UMK	HANYAKUDE		
12.1 ROM HLUHLUWE TAXI RANK TO POINT WITHIN THE PROVINCE OF KZN ONLY. NO PICKING UP OR SETTING DOWN OF PASSENGERS EN ROUTE.				/INCE OF KZN ONLY. NO PICKING UP OR	
12.2	Н	ILUHLUW	/E TO MTUBATUBA.		
	FROM HLUHLUWE TOWN, TURN RIGHT INTO R22 ROAD, PASS MKONGE FARM, TURN LEFT ONTO N2 ROAD, PASS BUSHLANDS AREA, MFEKAYI, CHARTERS CREEK, SHIKISHELA AREA, TURN LEFT ONTO R618 ROAD TO MTUBATUBA TOWN TAXI RANK AND RETURN USING THE SAME ROUTE.			REEK, SHIKISHELA AREA, TURN LEFT ONTO	
12.3	Н	ILUHLUV	/E TO EMPANGEN.		
	I FROM HLUHLUWE TURN RIGHT ONTO R22 ROAD PASS MKONGE FARM, TURN LEFT ONTO N2 ROAD PROCEED TO MTUBA, KWAMSANE, MFOLOZI, MBONAMBI AREA, TURN RIGHT ONTO D249 NSELENI ROAD, PROCEED ONTO D342 ROAD, RICHARDSBAY, TURN RIGHT ONTO N2 ROAD, PASS NSEZI RIVER, TURN RIGHT ONTO R102 ROAD, PASS EMPANGENI RAIL AND BACK.				AREA, TURN RIGHT ONTO D249 NSELENI N RIGHT ONTO N2 ROAD, PASS NSEZI RIVER,
	HLUHLUWE - DURBAN. 2207TM2206LS10146451,KZNBRCEMP000054632 FROM HLUHLUWE TOWN, USING THE SAME ROUTE AS ABOVE ON N2 ROAD, PASS EMPANGENI RAIL, DLANGEZWA, ON R102 ROAD PASS MTHUNZINI TURN LEFT ONTO R66 ROAD, GINGINDLOVU PROCEED TO DOKODWENI, TURN RIGHT ONTO N2 ROAD, TURN LEFT TO TUGELA PLAZA AND RIGHT ONTO 258 ROAD MADADENI, PROCEED TO N2 ROAD, TURN RIGHT ONTO R74 ROAD, TURN RIGHT ONTO D233 ROAD, PROCEED ONTO R102 ROAD, PASS ESHAKA VILLAGE, PROCEED ONTO M4 ROAD BALLITO, PROCEED ONTO N2 ROAD, PASS M43 ROAD TONGAAT, TURN LEFT ONTO M41 ROAD, UMHLANGA ROCKS, RIGHT TO M17 ROAD BEREA CENTRE AND BACK. 2207TM22077Z10146452,KZNBRCEMP000056433			FT ONTO R66 ROAD, GINGINDLOVU PROCEED FT TO TUGELA PLAZA AND RIGHT ONTO 258 ONTO R74 ROAD, TURN RIGHT ONTO D233 AGE, PROCEED ONTO M4 ROAD BALLITO, URN LEFT ONTO M41 ROAD, UMHLANGA	
	н	ILUHLUW	/E TO MKUZE		
			UHLUWE TOWN, TURN ONTO R22 ROAD, T GA, BAYALA, TURN RIGHT TO MKHUZE TAX		
	Н	ILUHLUW	/E - GAUTENG.		
	2207TM1205GJ10146453,KZNBRCEMP0000056434 FROM HLUHLUWE TOWN, TURN RIGHT ONTO R22 ROAD, TURN RIGHT ONTO N2 ROAD, PASS MKUZE, PONGOLA, PIET RETIEF, PROCEED ONTO R29 ROAD, PASS EMELO, BETHAL, KINROSS, LEANDRA, TURN LEFT ONTO R29 ROAD, TURN RIGHT ONTO N17 ROAD, PASS SPRINGS, BRAKPAN TOLL PLAZA, PROCEED AND PASS GERMISTON, TURN LEFT ONTO N3 ROAD, TURN LEFT ONTO N17 ROAD PASS CLEVELAND, TURN LEFT ONTO RISSIK STREET, TURN RIGHT ONTO DEVILLIERS STREET, LEFT ONTO WANDERERS STREET, ENTERING PARK CITY RANK AND RETURN.			SS EMELO, BETHAL, KINROSS, LEANDRA, AD, PASS SPRINGS, BRAKPAN TOLL PLAZA, ROAD, TURN LEFT ONTO N17 ROAD PASS GHT ONTO DEVILLIERS STREET, LEFT ONTO	
12.4					

	transport	GAZETTE
2	Department:	
R	Transport	LGKZNG64-2017-
	Province of KwaZulu-Natal	MAR
		REGION: ALL
12.5	FROM HLUHLUWE TOWN, TURN ONTO R22 ROAD, TURN LEFT ON MHLOSINGA, BAYALA, TURN RIGHT ONTO ROAD TO MKHUZ	
12.6	FROM HLUHLUWE TOWN, TURN RIGHT ONTO R22 ROAD, TURN RI PONGOLA, PIET RETIEF, PROCEED ONTO R29 ROAD, PASS EMEL TURN LEFT ONTO R29 ROAD, TURN RIGHT ONTO N17 ROAD, PASS PROCEED AND PASS GERMISTON, TURN LEFT ONTO N3 ROAD, TU CLEVELAND, TURN LEFT ONTO RISSIK STREET, TURN RIGHT ONT WANDERERS STREET, ENTERING PARK CITY RANK AND RETURN	O, BETHAL, KINROSS, LEANDRA, S SPRINGS, BRAKPAN TOLL PLAZA, JRN LEFT ONTO N17 ROAD PASS O DEVILLIERS STREET, LEFT ONTO
12.7	NHLWATHI TO HLUHLUWE TAXI RANK.	
	FROM NHLWATHI CLINIC P451 ROAD PASS TEBHA, MATSHAMHLO P475 PASS ZIBAYENI TRIBAL, NGODINI AREA AND PASS ZIFUNDEI NGANWINI ONTO R22 ROAD PASS SIMOLO AREA TREE LODGE UM PROCEED AND PASS MKONGE FARM TO HLUHLUWE TAXI RANK	NI MACABUZELA AND TURN LEFT AT IZINENE RIVER AND CROSS N2 ROAD
12.8	HLUHLUWE TAXI RANK TO HLABISA.	
	FROM HLUHLUWE TAXI RANK TURN RIGHT TO PROCEED TO R22 CROSS N2 ROAD PASS TREE LODGE KWASIMOLO AND TURN RIG ZIEUNDENI SCHOOL NGOODINI AREA, EZIBAYENI TRIBAL, PASS K TURN LEFT ONTO P475 PASS NHLWATHI CLINIC, PROCEED AND F WELA RIVER AND INZIMANENI RIVER PROCEED PASS HLABISA HO RETURN THE SAME ROUTE.	HT ONTO P475 ROAD PASS WESAMATHONGA, KWATEBA AND PASS SOKESIMBONE STORE CROSS
12.9	HLUHLUWE TAXI RANK TO NONGOMA TAXI RANK.	
	FROM HLUHLUWE TURN RIGHT TO R22 ROAD PASS MKONGE FAR LODGE TURN RIGHT ONTO P475 ROAD PASS ZIFUNDENI NGODINI MTHWADLANA STORE, EVUKANE AREA CROSS IWELA RIVER AND ROAD PASS MVULAZI AREA, BHEKUMTHETHWA, IMONA RIVER TO TO THE SAME ROUTE.	AREA ZIBAYENI TRIBAL, PROCEED TURN RIGHT ONTO R618
12.10	HLUHLUWE TO MBAZWANE TAXI RANK.	
	FROM HLUHLUWE TAXI RANK TURN LEFT ONTO R22 ROAD PASS PROCEED ONTO R22 ROAD. PASS FALSE BAY, KWAKAAS, MDUKU MKUZE RIVER PROCEED ONTO R22 ROAD TO MBAZWANE TAXI R ROUTE.	J, AND MNQOBOKAZI PASS LOWER
12.11	.MNQOBOKAZI TO HLUHLUWE TAXI RANK	
	FROM MNQOBOKAZI INTO R22 ROAD PASS KWAGIBA SCHOOL, EN MAKHASA TRIBAL, PROCEED AND PASS ISIBHIAYI RIVER, KWAKA TOWN AND RETURN TO THE SAME ROUTE.	
12.12	NOMPONDO TO HLUHLUWE TAXI RANK.	
	FROM NOMPONDO STORE ONTO D856 PASS NCEMANE TURN ON MAZINYWENI, KWABHEJANE, MGANWINI, KWASIMOLO AND CROS LODGE AND CROSS N2 ROAD MKONGE FARM TO HLUHLUWE AND	S UM ZINENE RIVER PASS TREE

		transport Department: Transport Province of KwaZulu-Natal		GAZETTE LGKZNG64-2017- MAR REGION: ALL
1)	Application	Number: APP0085982	2)	Gazette Number: LGKZNG64-2017-MAR
3)	Applicant: M ID NO. 7105 Association		4)	Applicant Address: PO BOX 474 SHELLY BEACH KWAZULU-NATAL
5)		ence Holder: NOT APPLICABLE APPLICABLE	6)	4265 Existing Licence Holder Address: NOT APPLICABLE
7)	Type of appl	ication: NEW OPERATING LICENCE	8)	Operating Licence Number: NOTAVAILABLE
9)	Vehicle Type	: MINIBUS	10)	1 X 15 (SEATED) + 0 (STANDING)
11)	Region: UGL	J-OGWINI		
12.1	GUGULE	THU TO PORTSHEPSTONE.		
	FARM. N BOTTLES SETTLEM CHURCH HOTEL, T (THESE A ALTERNA GUGULE TURN LE MCHUNU PICKUPS	THU D916 OKHALWENI, MADLALA, RAILWA FT AT PLANGWENI, MATHANGE, MADLALA	CHUR BETE S, ZES T MAN T SHE Y TRA , MAN FARM,	ACKING, TURN LEFT ON P55 PADDOCK ROAD, NYANDEZULU TAXI RANK, PROCED WITH
	ALTERNA	ATIVE 2		
	GUGULE MAFU, N	THU D916 OKHALWENI SPORT GROUNDS, D1. THINGWANA BRIDGE, MADWALENI, MZ ENI, KWAMAFU NO.2, RAILWAY TRACKING	INDLE	MUNITY HALL ESIKHALENI, MZINDLE, KWA E, KWA MAFU, NO. 1 THINGWANA BRIDGE, N RIGHT P55 USING ROUTE STATE ON
	ALTERNA	ATIVE 3.		
	KWANTA ROBOTS OSLO BE MCARTH	KA, BOMELA, KWATATA, ASSEMBLIES OF P55, FOSI, TURN LEFT MYOLA, DRIVE INN, ACH 01, OLSO BEACH 02, DAWN VIEW, SHI UR STREET REYNOLD STREET, DENNIS SH ON MANDELA DRIVE INTO RIDER STREET I	GOD, MC D IP WR HEPS	DONALD FARM, NASH GARAGE, BOBOYI RIVER
12.2	MAPHUM BHULUNO PROCEE PROCEE	IULO, NKOMO, DĹANGENI ESIKHALENI, NĎI GA, THAFENI KWAHLONGWA, BHEQU, BRIE D TO PORT SHEPSTONE USING PARAGRAI D TO PORT SHEPSTONE TURN RIGHT TO K MBELE MKHIZE, MATOTO TURN AROUND	UMEN DGE, I PH 01 (WAM	INSINGIZI SCHOOL D1055 BACK TO P55 1 DIRECT AND RETURN NYANDEZULU P55

		transport Department: Transport Province of KwaZulu-Nat	al	GAZETTE LGKZNG64-2017- MAR REGION: ALL
12.3	FARM, ST CROSS R UNION M DROP OF	AND PIPE, MSIKABA A241 OBOTS P55, FOSI, SHELL OTORS, ST MIKES DROP (EZIMANGWENI, MAVUNDLA SCHOO 0, SANGWENI TAXI RANK, BETHANI Y BEACH BUS STOP, TURN RIGHT A DFF R620, UVONGO BUS STOP, DOU MANABA, LUCKYS LOMAN, MIDAS,	SPORT GROUND, BUYANI, ND JOIN R620. PICK & PAY, JGLAS MITCHEL BIRD PARK
12.4	PICK UP,		N LEFT TO ROAD D1014, MZOTHO P SHA RIVER BOUNDARY TURN AROU	
12.5	FAITH MIS SPORT G APOSTOL	SSION, KWATATA, NQOKO ROUND, KLUSNER FARM .IDEN, MEMEZI, NORWEG	JRN RIGHT INTO P55 INYANDEZULU BOTTLE STORE, MDLUNGWANA, S SETTLEMENT STORE, TURN LEFT IZ AN CHURCH, KZT JOIN N2 MARBUR IEPSTONE TAXI RANK DIRECT AND	ANGWENI, RÁNK, BETINIA, ZOTSHA ROBOTS, ZEST, RG AND TURN RIGHT INTO
12.6	CHURCH, BETINA S KWAFOSI UVONGO LUCKY LC SANDS, T	FAITH MISSION, KWATAT PORT GROUND, KLUSNE , SOUTH COAST MALL, JO BUS STOP, DOUGLAS MI DMATI, MIDAS, TURN LEF URN RIGHT INTO UPLANI	CHU TURN RIGHT INTO P55 INYAND A, NQOKO BOTTLE STORE, MDLUN R FARM SETTLEMENT STORE, GO T NN R620. SHELLY BEACH BUS STO ICHEL, BIRD PARK DROP OFF, FED AT ROBOT INTO MARINE DRIVE, M NOAD AND TURN RIGHT INTO ERA I RANK DIRECT AND RETURN USING	GWANA, SANGWENI RANK, THROUGH IZOTSHA ROBOTS, P, UNION MOTORS, ST MITCHEL, ERATED TIMBERS, MANABA, IARGATE HOTEL, MARGATE ASMUS ROAD, SAPS, AND TURN

		transport Department: Transport Province of KwaZulu-Natal			GAZETTE LGKZNG64-2017- MAR REGION: ALL
1)	Application I	Number: APP0086212	2)	Gazette Number: LG	KZNG64-2017-MAR
´ I	Applicant: W D NO. 91010 Association:		4)	Applicant Address: PO BOX 520 PONGOLA 3170	
		ence Holder: NOT APPLICABLE APPLICABLE	Existing Licence Hol NOT APPLICABLE	der Address:	
7) -	Гуре of appl	ication: NEW OPERATING LICENCE	8)	Operating Licence N	umber: NOTAVAILABLE
9) V	/ehicle Type	: MINIBUS	10)	1 X 15 (SEATED) + 0	(STANDING)
11) 1	Region: ZUL	ULAND			
12.1	NCONTSH	HANE TO PONGOLA.			
		COTSHANE TAXI RANK B TURN RIGHT TO P ROCEED TO NAUDE STREET; TURN RIGHT			
12.2	FROM PC RETURN.	NGOLA TAXI RANK, TURN LEFT JOIN NAUI	DE ST	REET, TURN RIGHT T	O ONVERWACHT AND
12.3	PONGOL/	A TO PONGOLA SUGAR MILL.			
		PONGOLA TAXI RANK, TURN LEFT JOIN N2) RETURN.	, PRO	CEED AND TURN RIG	HT TO PONGOLA SUGAR
12.4	BOARDER CROSSIN PROCEEL	DNGOLA TAXI RANK, JOIN N2 TO GOLELA C R POST AND RETURN TO THE CROSSING, IG (JOZINI TURN OFF), TURN LEFT JOINING D TO KWASKIIEMELELE CROSS, TURN RIGI NASE TAXI RANK AND RETURN.	TURN G JOZI	LEFT JOIN N2, PROC NI ROAD AND PROCE	EED TO INKONKONI ED TO JOZINI TOWN,
12.5	PONGOL/	A TO NONGOMA.			
		PONGOLA TAXI RANK, TURN LEFT INTO N2 ID PROCEED TO NONGOMA TOWN AND PF URN.			
12.6	AND TUR TURN RIC	NGOLA TAXI RANK TURN LEFT INTO N2 AN N RIGHT TO R60 AND PROCEED TO VRYHE GHT INTO CICIL EMME STREET, TURN LEFT TAXI RANK AND RETURN.	EID, R	69, TURN INTO CHUR	CH STREET IN VRYHEID,
12.7	PONGOL	A TO DURBAN.			
	FROM PONGOLA TAXI RANK, TURN RIGHT INTO AND ALONG N2, TO GOGELA, PROCEED TO HLUHLUWE , MTUBATUBA, EMPANGENI ON N2, LEAVING THE N2 AT MOUNT EDGECOMBE, JOIN AND PROCEED ALONG R67, TURN RIGHT AT THE FIRST INTERSECTION TO ARGYLE ROAD, TURN RIGHT AT THE FIRST ROBOTS. PROCEED TO UMGENI ROAD AND TURN RIGHT TO DURBAN TAXI RANK AND RETURN.				JOIN AND PROCEED RN RIGHT AT THE FIRST
12.8	ROAD, TU R34, PRO	DNGOLA TAXI RANK, TURN RIGHT INTO N2, JRN LEFT INTO R33 TO PAULPIETTERSBUF CEED AND TURN LEFT TO UTRECHT, JOIN VCASTLE TAXI RANK AND RETURN.	rg, Mi	PEVANE, BLOEDRIVE	R, TURN RIGHT INTO
12.9	PONGOL/	A TO PIETERMARITZBURG			
	TO PAULI LEFT INT ESTCOUF	DNGOLA TAXI RANK, TURN RIGHT INTO N2, PIETTERSBURG, VRYHEID, BLOODRIVER, I O FIRST ROBOTS AND PROCEED, TURN RI RT, MOOIRIVER, HOWICK, PROCEED AND T IT ROBOTS INTO PIETERMARITZBURG CITY	ound Ght I Turn	EE, JOIN R68 AND PR NTO R74, TURN LEFT OFF TO GREYTOWN F	OCEED TO N11, TURN INTO N3, PROCEED TO ROAD, TURN RIGHT TO

		transport Department: Transport Province of KwaZulu-Natal	GAZETTE LGKZNG64-2017- MAR REGION: ALL		
12.10	PONGOLA TO PEIT RETIEF.				
	FROM PONGOLA TAXI RANK, TURN RIGHT INTO N2, PROCEED TO PIET RETIEF, TURN LEFT INTO PIET RETIEF TAXI RANK AND RETURN.				
12.1		FROM AUTHORISED TAXI RANK IN IKHWEZI TO POINTS WITHIN THE PROVINCE OF KWAZULU-NATAL ONLY. NO PICKING UP OR SETTING DOWN OF PASSENGERS EN ROUTE.			
12.12	N17,PRO PROCEE	NGOLA TAXI RANK, TURN RIGHT INTO N2, I CEED TO BETHAL, TRICHARDT, KINROSS, L D TO M1, TURN LEFT INTO RISSIK STREET , D INTO JOHANNESBURG PARK CITY TAXI R	EANDRA, DEVON, SPRINGS, BENONI, GERMISTON, TURN RIGHT INTO DEVILARS STREET AND		

		transport Department: Transport Province of KwaZulu-Natal			GAZETTE LGKZNG64-2017- MAR REGION: ALL
1)	Application N	Number: APP0086220	2)	Gazette Number: LG	KZNG64-2017-MAR
3)	Applicant: NI ID NO. 61050 Association:		4)	Applicant Address: P O BOX 520 PONGOLA	
				P O BOX 520 PONGOLA P O BOX 1460 PONGOLA	
				P. O. BOX 520 PONGOLA	
5)	Existing Lice ID NO. NOT A	ence Holder: NOT APPLICABLE APPLICABLE	6)	3170 Existing Licence Hol NOT APPLICABLE	der Address:
7)	Type of appli	ication: NEW OPERATING LICENCE	8)	Operating Licence N	umber: NOTAVAILABLE
	Vehicle Type Region: ZUL		10)	1 X 15 (SEATED) + 0	(STANDING)
12.1		HANE TO PONGOLA.			
		OTSHANE TAXI RANK B TURN RIGHT TO P ROCEED TO NAUDE STREET; TURN RIGHT			
12.2	FROM PO RETURN.	NGOLA TAXI RANK, TURN LEFT JOIN NAUI	DE ST	REET, TURN RIGHT T	O ONVERWACHT AND
12.3	PONGOLA	A TO PONGOLA SUGAR MILL.			
		PONGOLA TAXI RANK, TURN LEFT JOIN N2 RETURN.	, PRC	CEED AND TURN RIG	HT TO PONGOLA SUGAR
12.4	BOARDEF CROSSIN PROCEED	NGOLA TAXI RANK, JOIN N2 TO GOLELA C R POST AND RETURN TO THE CROSSING, G (JOZINI TURN OFF), TURN LEFT JOINING D TO KWASKIIEMELELE CROSS, TURN RIG NASE TAXI RANK AND RETURN.	TURN i JOZI	LEFT JOIN N2, PROC NI ROAD AND PROCE	EED TO INKONKONI ED TO JOZINI TOWN,
12.5	PONGOLA	A TO NONGOMA.			
		PONGOLA TAXI RANK, TURN LEFT INTO N2 ID PROCEED TO NONGOMA TOWN AND PF URN.			
12.6	AND TURI TURN RIG	NGOLA TAXI RANK TURN LEFT INTO N2 AN N RIGHT TO R60 AND PROCEED TO VRYHE GHT INTO CICIL EMME STREET, TURN LEFT TAXI RANK AND RETURN.	EID, R	69, TURN INTO CHUR	CH STREET IN VRYHEID,

		transport Department: Transport Province of KwaZulu-Natal		GAZETTE LGKZNG64-2017- MAR REGION: ALL
12.7	PONGOL	A TO DURBAN.		
	, MTUBAT ALONG R	NGOLA TAXI RANK, TURN RIGHT INTC UBA, EMPANGENI ON N2, LEAVING TH 67, TURN RIGHT AT THE FIRST INTERS PROCEED TO UMGENI ROAD AND TU	E N2 AT MOUNT EDGECOMBE ECTION TO ARGYLE ROAD, TU	JOIN AND PROCEED JRN RIGHT AT THE FIRST
12.8	ROAD, TU R34, PRO	NGOLA TAXI RANK, TURN RIGHT INTO JRN LEFT INTO R33 TO PAULPIETTERS CEED AND TURN LEFT TO UTRECHT, VCASTLE TAXI RANK AND RETURN.	BURG, MPEVANE, BLOEDRIVE	ER, TURN RIGHT INTO
12.9	PONGOL	A TO PIETERMARITZBURG		
	TO PAUL	NGOLA TAXI RANK, TURN RIGHT INTC PIETTERSBURG, VRYHEID, BLOODRIV O FIRST ROBOTS AND PROCEED, TUR RT, MOOIRIVER, HOWICK, PROCEED A T ROBOTS INTO PIETERMARITZBURG	ER, DUNDEE, JOIN R68 AND PR N RIGHT INTO R74, TURN LEFT ND TURN OFF TO GREYTOWN	OCEED TO N11, TURN INTO N3, PROCEED TO ROAD, TURN RIGHT TO
12.10	PONGOL	A TO PEIT RETIEF.		
		NGOLA TAXI RANK, TURN RIGHT INTC AXI RANK AND RETURN.	N2, PROCEED TO PIET RETIE	F, TURN LEFT INTO PIET
12.11	N17,PRO PROCEEI	NGOLA TAXI RANK, TURN RIGHT INTC CEED TO BETHAL, TRICHARDT, KINRO D TO M1, TURN LEFT INTO RISSIK STR D INTO JOHANNESBURG PARK CITY T/	SS, LEANDRA, DEVON, SPRING EET , TURN RIGHT INTO DEVIL	S, BENONI, GERMISTON,
12.12		THORISED TAXI RANK IN IKHWEZI TO O PICKING UP OR SETTING DOWN OF		E OF KWAZULU-NATAL

		transport Department: Transport Province of KwaZulu-Natal			GAZETTE LGKZNG64-2017- MAR REGION: ALL
1)	Application	Number: APP0086227	2)	Gazette Number: LG	KZNG64-2017-MAR
	Applicant: N ID NO. 7411 Association		4)	Applicant Address: PO BOX 1714 PONGOLA 3170	
5)		ence Holder: NOT APPLICABLE APPLICABLE	6)	Existing Licence Hol NOT APPLICABLE	der Address:
7)	Type of app	lication: NEW OPERATING LICENCE	8)	Operating Licence N	umber: NOTAVAILABLE
9)	Vehicle Typ	e: MINIBUS	10)	1 X 15 (SEATED) + 0	(STANDING)
11)	Region: ZUI	LULAND			
12.1	NCONTS	HANE TO PONGOLA.			
		COTSHANE TAXI RANK B TURN RIGHT TO P ROCEED TO NAUDE STREET; TURN RIGHT			
12.2	FROM PO RETURN	ONGOLA TAXI RANK, TURN LEFT JOIN NAUI	DE ST	REET, TURN RIGHT T	O ONVERWACHT AND
12.3	PONGOL	A TO PONGOLA SUGAR MILL.			
		PONGOLA TAXI RANK, TURN LEFT JOIN N2 D RETURN.	, PRO	CEED AND TURN RIG	HT TO PONGOLA SUGAR
12.4	BOARDE CROSSII PROCEE	ONGOLA TAXI RANK, JOIN N2 TO GOLELA C R POST AND RETURN TO THE CROSSING, NG (JOZINI TURN OFF), TURN LEFT JOINING D TO KWASKIIEMELELE CROSS, TURN RIG ANASE TAXI RANK AND RETURN.	TURN G JOZI	LEFT JOIN N2, PROC NI ROAD AND PROCE	EED TO INKONKONI ED TO JOZINI TOWN,
12.5	PONGOL	A TO NONGOMA.			
		PONGOLA TAXI RANK, TURN LEFT INTO N2 ND PROCEED TO NONGOMA TOWN AND PF FURN.			
12.6	AND TUF TURN RI	ONGOLA TAXI RANK TURN LEFT INTO N2 AN RN RIGHT TO R60 AND PROCEED TO VRYHE GHT INTO CICIL EMME STREET, TURN LEFT D TAXI RANK AND RETURN.	EID, R	69, TURN INTO CHUR	CH STREET IN VRYHEID,
12.7	PONGOL	A TO DURBAN.			
	FROM PONGOLA TAXI RANK, TURN RIGHT INTO AND ALONG N2, TO GOGELA, PROCEED TO HLUHLUWE , MTUBATUBA, EMPANGENI ON N2, LEAVING THE N2 AT MOUNT EDGECOMBE, JOIN AND PROCEED ALONG R67, TURN RIGHT AT THE FIRST INTERSECTION TO ARGYLE ROAD, TURN RIGHT AT THE FIRST ROBOTS, PROCEED TO UMGENI ROAD AND TURN RIGHT TO DURBAN TAXI RANK AND RETURN.			JOIN AND PROCEED RN RIGHT AT THE FIRST	
12.8	ROAD, T R34, PR0	ONGOLA TAXI RANK, TURN RIGHT INTO N2, URN LEFT INTO R33 TO PAULPIETTERSBUF DCEED AND TURN LEFT TO UTRECHT, JOIN WCASTLE TAXI RANK AND RETURN.	rg, Mi	PEVANE, BLOEDRIVE	R, TURN RIGHT INTO
12.9	PONGOL	A TO PIETERMARITZBURG			
	TO PAUL LEFT INT ESTCOU	ONGOLA TAXI RANK, TURN RIGHT INTO N2, PIETTERSBURG, VRYHEID, BLOODRIVER, I TO FIRST ROBOTS AND PROCEED, TURN RI RT, MOOIRIVER, HOWICK, PROCEED AND T ST ROBOTS INTO PIETERMARITZBURG CITY	ound Ght I Turn	EE, JOIN R68 AND PR NTO R74, TURN LEFT OFF TO GREYTOWN I	OCEED TO N11, TURN INTO N3, PROCEED TO ROAD, TURN RIGHT TO

	transport Department: Transport Province of KwaZulu-Natal	GAZETTE LGKZNG64-2017- MAR REGION: ALL		
12.10	PONGOLA TO PEIT RETIEF.			
	FROM PONGOLA TAXI RANK, TURN RIGHT INTO N2, PROCEED TO PIET RETIEF, TURN LEFT INTO PIET RETIEF TAXI RANK AND RETURN.			
12.11	FROM PONGOLA TAXI RANK, TURN RIGHT INTO N2, PROCEED TO PIET RETIEF, ERMELO, JOIN N17,PROCEED TO BETHAL, TRICHARDT, KINROSS, LEANDRA, DEVON, SPRINGS, BENONI, GERMISTON, PROCEED TO M1, TURN LEFT INTO RISSIK STREET, TURN RIGHT INTO DEVILARS STREET AND PROCEED INTO JOHANNESBURG PARK CITY TAXI RANK NO-2 AND RETURN			
12.12	FROM AUTHORISED TAXI RANK IN IKHWEZI TO POINTS WITHIN THE PROVINCI ONLY. NO PICKING UP OR SETTING DOWN OF PASSENGERS EN ROUTE.	E OF KWAZULU-NATAL		

			transport Department: Transport Province of KwaZulu-Natal			GAZETTE LGKZNG64-2017- MAR REGION: ALL
1)	Ар	plication N	lumber: APP0086245	2)	Gazette Number: LG	KZNG64-2017-MAR
3)	ΙD	plicant: BF NO. 71022 sociation:		4)	Applicant Address: PO BOX 2105 ESTCOURT KWA-ZULU NATAL 3310	
5)			nce Holder: NOT APPLICABLE APPLICABLE	6)	Existing Licence Hol NOT APPLICABLE	der Address:
7)	Ту	pe of appli	cation: NEW OPERATING LICENCE	8)	Operating Licence N	umber: NOTAVAILABLE
9)	Ve	hicle Type	: MINIBUS	10)	1 X 14 (SEATED) + 0	(STANDING)
11)	Re	gion: UTH	UKELA			
12.1		WEMBEZI	TO ESCOURT			
		RANK, INT LOCKSLO AND TURI INTO MAF	APPROVED TAXI RANK IN WEMBEZI TO A TO LONGHOMES, MAHHASHINI, KHWEZI, V Y, NEWLANDS, LOADING AND OFFLOADIN N INTO C SECTION LOADING AND OFFLOA TIN ROAD, HELLET ROAD, CONNOR STRE K, OFFLOADING AND LOADING AND RETU	'. Q. D IG DING ET AN	EPO, FIVE ROOM, NK TURN RIGHT INTO P2 ND TURN LEFT INTO A	WEZELA, TURN LEFT TO 9 NTABAMHLOPHE ROAD LEXANDRA STREET INTO
		32.1. ALTE	ERNATIVE ROUTE			
	FROM P29 NTABAMHLOPHE ROAD, INTO HARRY MILLER ROAD, SUBWAY ROAD, ALBERT STREET, PHILLIP STREET, AND TURN RIGHT INTO ALEXANDRA STREET INTO TAXI RANK. OFFLOADING, LOADING AND RETURN THE FORWARD ROUTE IN REVERSE.					
		SETTING	DOWN AND PICKING UP PASSENGERS:			
		STREET 2. NARRO 3. MASON 4. MASON	FACTORY ROAD R103 INTO CONNOR STF INTO TAXI RANK. WTEX INTO LOSKOP ROAD. ITE INTO BROOMCLIFFE ROAD. ITE INTO BANK ROAD. C INTO BANK ROAD.	REET I	NTO ALEXANDRA	

	transport Department: Transport Province of KwaZulu-Natal			GAZETTE LGKZNG64-2017- MAR REGION: ALL
cation N	lumber: APP0086305	2)	Gazette Number: LG	KZNG64-2017-MAR
. 690322	25652089	4)	Applicant Address: P.O BOX 7011 ESTCOURT 3310	
		6)	Existing Licence Hol NOT APPLICABLE	der Address:
of appli	cation: NEW OPERATING LICENCE	8)	Operating Licence N	umber: NOTAVAILABLE
le Type:	MINIBUS	10)	1 X 13 (SEATED) + 0	(STANDING)
n: UTH	JKELA			
Rom App Iayamc Iayamc To Mar Reet In Everse	PROVED TAXI RANK IN KWA-XABA STORE DYA B , RIGHT INTO P29, NTABAMHLOPHE DYA, NEWLANDS, LOCHSLOY, WEMBEZI, C RTIN ROAD, INTO HELLET ROAD, RICHMON NTO THE TAXI RANK. OFFLOADING, LOADI	ROAD FFLO), LOADING AND OFFL ADING ONLY, AD, CONNOR STREET	OADING, PASS , INTO ALEXANDRA
 28.1. ALTERNATIVE ROUTE FROM P29 INTO HARRY MILLER ROAD, SUBWAY ROAD, ALBERT STREET, ALONG ALEXANDRA STREET INTO THE TAXI RANK AND RETURN ALONG THE FORWARD ROUTE IN REVERSE. SETTING DOWN AND PICKING UP PASSENGERS: 1.BACON FACTORY ROAD R103 INTO CONNOR STREET INTO ALEXANDRA STREET INTO TAXI RANK. 2.NARROWTEX INTO LOSKOP ROAD. 3.MASONITE INTO BROOMCLIFFE ROAD. 4.MASONITE INTO BANK ROAD. 				
	ant: N\ 69032: iation: ng Lice NOT A of appli e Type n: UTHI AYAMC OM API AYAMC OM API AYAMC O MAR REET II VERSE 1. ALTE OM P29 TURN A TTING I ACON TREET	Department: Transport Province of KwaZulu-Natal Ration Number: APP0086305 Rant: NV BHENGU . 6903225652089 Biation: ESTCOURT DISTRICT TAXI ASSOCIATION ing Licence Holder: NOT APPLICABLE . NOT APPLICABLE of application: NEW OPERATING LICENCE e Type: MINIBUS in: UTHUKELA AYAMOYA TO ESCOURT. OM APPROVED TAXI RANK IN KWA-XABA STORE AYAMOYA TO ESCOURT. OM APPROVED TAXI RANK IN KWA-XABA STORE AYAMOYA, NEWLANDS, LOCHSLOY, WEMBEZI, C O MARTIN ROAD, INTO HELLET ROAD, RICHMON REET INTO THE TAXI RANK. OFFLOADING, LOAD VERSE. 1. ALTERNATIVE ROUTE OM P29 INTO HARRY MILLER ROAD, SUBWAY RC O THE TAXI RANK AND TURN ALONG THE FORWARD ROUTE IN REVERS TTING DOWN AND PICKING UP PASSENGERS: ACON FACTORY ROAD R103 INTO CONNOR STR IREET INTO TAXI RANK.	Department: Transport Province of KwaZulu-Natal station Number: APP0086305 2) sant: NV BHENGU 4) . 6903225652089 4) station: ESTCOURT DISTRICT TAXI ASSOCIATION 6) . NOT APPLICABLE 6) . NOT APPLICABLE 6) . NOT APPLICABLE 10) n: UTHUKELA 10) n: UTHUKELA 10) AYAMOYA TO ESCOURT. 60 OM APPROVED TAXI RANK IN KWA-XABA STORE, INTO AYAMOYA, NEWLANDS, LOCHSLOY, WEMBEZI, OFFLO, 'O MARTIN ROAD, INTO HELLET ROAD, RICHMOND RO, REET INTO THE TAXI RANK. OFFLOADING, LOADING AN VERSE. 1. ALTERNATIVE ROUTE 0M P29 INTO HARRY MILLER ROAD, SUBWAY ROAD, A 'O THE TAXI RANK AND TURN ALONG THE FORWARD ROUTE IN REVERSE. TIING DOWN AND PICKING UP PASSENGERS: ACON FACTORY ROAD R103 INTO CONNOR STREET INTO	Department: Transport Province of KwaZulu-Natal ation Number: APP0086305 2) Gazette Number: LGP ation Number: APP0086305 2) Applicant Address: P.O BOX 7011 ant: NV BHENGU 4) Applicant Address: P.O BOX 7011 istation: ESTCOURT DISTRICT TAXI ASSOCIATION ESTCOURT 3310 ng Licence Holder: NOT APPLICABLE 6) Existing Licence Hol NOT APPLICABLE of application: NEW OPERATING LICENCE 8) Operating Licence Not NOT APPLICABLE of application: NEW OPERATING LICENCE 8) Operating Licence Not NOT APPLICABLE of application: NEW OPERATING LICENCE 8) Operating Licence Not NOT APPLICABLE of application: NEW OPERATING LICENCE 8) Operating Licence Not NOT APPLICABLE of application: NEW OPERATING LICENCE 8) Operating Licence Not NOT APPLICABLE of application: NEW OPERATING LICENCE 9) 1 X 13 (SEATED) + 0 n: UTHUKELA 10) 1 X 13 (SEATED) + 0 or UTHUKELA 10) 1 X 13 (SEATED) + 0 or UTHUKELA 10) 1 X 13 (SEATED) + 0 or UTHUKELA 10) 1 X 13 (SEATED) + 0 or UTHUKELA 10) 1 X 13 (SEATED) + 0

		transport Department: Transport Province of KwaZulu-Natal		GAZETTE LGKZNG64-2017- MAR REGION: ALL
1)	Application N	lumber: APP0086313	2)	Gazette Number: LGKZNG64-2017-MAR
3)	Applicant: BF ID NO. 60010 Association:		4)	Applicant Address: P O BOX 397 BERGVILLE KWAZULU-NATAL
				3350
5)	Existing Lice ID NO. NOT A	nce Holder: NOT APPLICABLE APPLICABLE	6)	Existing Licence Holder Address: NOT APPLICABLE
7)	Type of appli	cation: NEW OPERATING LICENCE	8)	Operating Licence Number: NOTAVAILABLE
9)	Vehicle Type	: MINIBUS	10)	1 X 15 (SEATED) + 0 (STANDING)
11)	Region: UTH	UKELA		
12.	FROM BE RIGHT TC TURN LEF STREET, STREET, RIGHT TC	TATHAM ROAD, TURN RIGHT TO KINGS T TMC KECHEN STREET, TURN LEFT TO TURN TO WARDEN STREET, JOIN N3, TU TURN TO R86, JOIN VOORTREKKER STR	WAY, T) PERC` RN LEF EET, Tl	EET, TURN LEFT TO SHARRAT STREET, TURN URN RIGHT TO P340, TURN RIGHT TO N5, Y STREET, TURN RIGHT TO ALEXANDER T TO R54, STRAIGHT TO R42, JOIN HOUTKOP JRN LEFT TO BEACONSFIELD STREET, TURN RAIGHT TO VEREENIGING TAXI RANK AND

			transport Department: Transport Province of KwaZulu-Natal			GAZETTE LGKZNG64-2017- MAR REGION: ALL
1)	Applica	ation	Number: APP0086324	2)	Gazette Number: LG	KZNG64-2017-MAR
3)	ID NO.	6402	IT MPUNGOSE 115788087 : NKANDLA TAXI OWNERS ASSOCIATION	4)	Applicant Address: PO BOX 125 NKANDLA 3855	
5)			ence Holder: NOT APPLICABLE APPLICABLE	6)	Existing Licence Hol NOT APPLICABLE	der Address:
7)	7) Type of application: NEW OPERATING LICENCE 8) Operating Licence Number: NOTAVAILABLE					
9)	Vehicle	тур	e: MINIBUS	10)	1 X 15 (SEATED) + 0	(STANDING)
11)	Region	: UTH	IUNGULU			
12.1			DLA TO EMPANGENI: FROM APPROVED TA D TO EMPANGENI TAXI RANK AND RETURI		NK AT NKANDLA, INTO) P50/3 R66, AND
12.2			A TO MELMOTH:FROM APPROVED TAXI RA D PROCEED TO MELMOTH TAXI RANK RET		T NAKANDLA INTO P5	50/3, INTO R34, INTO
12.3			A TO ULUNDI:FROM APPROVED TAXI RANI ND PROCEEDTO ULUNDI TAXI RANK AND F			R34, INTO R34, INTO R66
12.4	PRC AT I	CEE	LA TO ESHOWE: FROM APPROVED TAXI R DTO ESHOWETAXI RANK AND RETURN.3.2 DLA INTO P50/3 INTO R34, INTO P50/2, INTO IK AND RETURN.	. ALTE	RNATIVE ROUTE: FR	OM APROVED TAXI RANK
12.5			A TO DUNDEE: FROM APPROVED TAXI RA , PROCEED TO DUNDEE TAXI RANK AND F			3, LEFT INTO R68, LEFT
12.6			A TO NQUTHU: FROM APPROVED TAXI RAI TO R68, PROCEED TO NQUTHU TAXI RANK			3, TURN LEFT INTO R34,
12.7			A TO VRYHEID: FROM APPROVED TAXI RA UTHU, TURN RIGHT AND PROCEED TO VR			
12.8			A TO KWA – DLOMO: FROM APPROVED TA) GHT INTO P708 AND PROCEED TO ENDUNG			
12.9	NKANDLA TO JOHANNESBURG: FROM APPROVED TAXI RANK AT NKANDLA, INTO P50/3, INTO R34, PASS NQUTHU, UTRECHT, INTO N22, PASS VOLKRUST, STANDERTON, BULTO, TURN RIGHT INTO N3 AND PROCEED TO JOHANNESBURG, INTO TURN LEFT TO M2 MAIN ROAD AND TURN LEFT TO HARROW ROAD AND THEN TURN LEFT ANDERSON ROAD THEN TURN RIGHT INTO TROY STREET. PROCEED STRAIGHT TO PARK CITY TAXI RANK DIRECT AND RETURN ALONG WITH M2 ROAD TURN TO RISSIK STREET THEN STRAIGHT AND TURN RIGHT TO DEVILIES STREET STRAIGHT TO PARK CITY TAXI RANK DIRECT AND RETURN.					
12.1			A TO FORT LOUIS: FROM APPROVED TAX UIS TAXI RANK AND RETURN.	I RANI	K AT NKANDLA INTO F	250/3, AND PROCEED TO
12.1	PRC	DCEE	LA TO VUMANHLAMVUFROM APPROVED TA D TO VUMANHLAMVU TAXI RANK AND RET	URN.		
12.1			LA TO KWA-JELE : FROM APPROVED TAXI F D TO KWA-JELE TAXI RANK TAXI RANK AN			0/3, LEFT INTO P90 AND
12.1	R66 ROL PRC	, INT(JTE: / DCEE	A TO DURBAN: AS PER ROUTE TO ESHOW O N2 AND PROCEED TO APPROVED TAXI R AS PER ROUTE ABOVE, PROCEED INTO N2 D TO DURBAN TAXI RANK AND RETURN.	ANK I , PAS	N DURBAN AND RETU S MANDENI, STANGEF	IRN.ALTÉRNATIVE R, TONGAAT AND
12.1			KANDLA TAXI RANK TO POINT WITHIN THE DOWN OF PASSENGERS EN ROUTE.	PROV	INCE OF KZN ONLY. N	NO PICKING UP OR

		transport Department: Transport Province of KwaZulu-Natal		GAZETTE LGKZNG64-2017- MAR REGION: ALL
1)	Application N	lumber: APP0086325	2)	Gazette Number: LGKZNG64-2017-MAR
3)	Applicant: Po ID NO. 76060 Association:		4)	Applicant Address: PO BOX 397 BERGVILLE KWA ZULU NATAL 3350
5)	Existing Lice ID NO. NOT A	nce Holder: NOT APPLICABLE APPLICABLE	6)	Existing Licence Holder Address: NOT APPLICABLE
7)	Type of appli	cation: NEW OPERATING LICENCE	8)	Operating Licence Number: NOTAVAILABLE
9)	Vehicle Type	: MINIBUS	10)	1 X 15 (SEATED) + 0 (STANDING)
11)	Region: UTH	UKELA		
12.1	FROM SA	NDLWANA TAXI RANK, STRAIGHT WITH	I P1359 T	O BERGVILLE, RETURN ON THE SAME ROUTE

		transport		GAZETTE	
2		Department: Transport		LGKZNG64-2017- MAR	
		Province of KwaZulu-Natal		REGION: ALL	
1)	Application N	Number: APP0086326	2)	Gazette Number: LGKZNG64-2017-MAR	
3)	Applicant: DI ID NO. 56052 Association:		4)	Applicant Address: P O BOX 397 BERGVILLE KWAZULU NATAL	
				3350	
5)	Existing Lice ID NO. NOT A	APPLICABLE	6)	Existing Licence Holder Address: NOT APPLICABLE	
7)	Type of appli	ication: NEW OPERATING LICENCE	8)	Operating Licence Number: NOTAVAILABLE	
9)	Vehicle Type	: MINIBUS	10)	1 X 15 (SEATED) + 0 (STANDING)	
11)	Region: UTH	UKELA			
12.1	12.1 FROM GREENPOINT TAXI RANK, STRAIGHT WITH D282, TURN RIGHT TO P30, TURN LEFT TO KINGSWAY, TURN RIGHT TO TATHAM ROAD, TURN LEFT TO WEST STREET, TURN LEFT TO BERGVILLE TAXI RANK AND RETURN TO THE SAME ROUTE.				

		transport Department: Transport Province of KwaZulu-Natal		GAZETTE LGKZNG64-2017- MAR REGION: ALL
1)	Application N	lumber: APP0086328	2)	Gazette Number: LGKZNG64-2017-MAR
3)	Applicant: S0 ID NO. 61101 Association:		4)	Applicant Address: P.O BOX 6212 BERGVILLE 3350
5)	Existing Lice ID NO. NOT A	nce Holder: NOT APPLICABLE PPLICABLE	6)	Existing Licence Holder Address: NOT APPLICABLE
7)	Type of appli	cation: NEW OPERATING LICENCE	8)	Operating Licence Number: NOTAVAILABLE
9)	Vehicle Type	: MINIBUS	10)	1 X 13 (SEATED) + 0 (STANDING)
11)	Region: UTH	UKELA		
12.1	BERGVILLE TO LADYSMITH FROM BERGVILLE STREET TAXI RANK, STRAIGHT WITH HIGH STREET, TURN LEFT INTO SHARRAT STREET, TURN RIGHT INTO TATHAM ROAD, TURN RIGHT INTO KINGSWAY, TURN RIGHT INTO P340, TURN INTO P30 TURN LEFT INTO P110, TURN RIGHT INTO N11-1, TURN LEFT INTO MURCHISON STREET, TURN RIGHT INTO KING STREET, TURN LEFT TO INTO LYLLEL STREET, TURN RIGHT INTO LADYSMITH TAXI RANK.			
12.2		ROAD, TURN LEFT TO WEST STREET, T		URN RIGHT TO KINGSWAY, TURN RIGHT TO T TO BERGVILLE TAXI RANK AND RETURN TO

	transport Department: Transport Province of KwaZulu-Natal		GAZETTE LGKZNG64-2017- MAR REGION: ALL
1)	Application Number: APP0086337	2)	Gazette Number: LGKZNG64-2017-MAR
	Applicant: MS HLATSHWAYO ID NO. 6401085440083 Association: BERGVILLE TAXI ASSOCIATION	4)	Applicant Address: P.O. BOX 397 BERGVILLE KWAZULU-NATAL
5)	Existing Licence Holder: NOT APPLICABLE ID NO. NOT APPLICABLE	6)	3350 Existing Licence Holder Address: NOT APPLICABLE
7)	Type of application: NEW OPERATING LICENCE	8)	Operating Licence Number: NOTAVAILABLE
9)	Vehicle Type: MINIBUS	10)	1 X 15 (SEATED) + 0 (STANDING)
11)	Region: UTHUKELA		
12.1	HAMBROOK RO BERGVILLE FROM HAMBROOK TAXI RANK, STRAIGHT WITH TURN RIGHT INTO TATHAM ROAD, TURN LEFT RANK AND RETURN TO THE SAME ROUTE.		
12.2	BERGVILLE TO QWAQWA FROM BERGVILLE TA SHARRAT STREET, TURN RIGHT TO TATHAM R TURN LEFT TO R712, TURN LEFT TO R57, TURN STREET, TURN LEFT TO SINSENG TAXI RANK A	OAD, TUR I LEFT TO	N LEFT TO KINGSWAY, TURN RIGHT TO P340, PHUTHADITJABA, TURN LEFT TO MONOR
12.3	BERGVILLE TO LADYSMITH FROM BERGVILLE STREET TAXI RANK, STRAIGHT WITH HIGH STREET, TURN LEFT INTO SHARRAT STREET, TURN RIGHT INTO TATHAM ROAD, TURN RIGHT INTO KINGSWAY, TURN RIGHT INTO P340, TURN INTO P30 TURN LEFT INTO P110, TURN RIGHT INTO N11-1, TURN LEFT INTO MURCHISON STREET, TURN RIGHT INTO KING STREET, TURN LEFT TO INTO LYLLEL STREET, TURN RIGHT INTO LADYSMITH TAXI RANK.		
12.4	FROM BERGVILLE TAXI RANK STRAIGHT WITH LEFT INTO WEST STREET, TURN LEFT INTO P1 INTO SHEPSTONE AVENUE, TURN RIGHT INTO RANK AND RETURN INTO THE SAME ROUTE.	1-1, TURN	RIGHT INTO N3, TURN LEFT R103, TURN LEFT
12.5	BERGVILLE TO NEWCASTLE FROM NEWCASTL RIGHT TO SHARRAT STREET, TURN RIGHT TO RIGHT TO P340, TURN RIGHT TO P30, TURN LEI TO LYLLEL STREET, JOIN CROWSHAW STREET TURN RIGHT INTO ALLEN STREET, TURN LEFT SAME ROUTE.	SOUTH ST FT TO P11 AND JOIN	REET, TURN LEFT TO KINGSWAY, TURN -1, TURN RIGHT TO KING STREET, TURN LEFT I NEWCASTLE ROAD, JOIN N11, STRAIGHT,
12.6	FROM BERGVILLE TAXI RANK STRAIGHT WITH LEFT TO WEST STREET, TURN LEFT TO P11-1, STRAIGHT TO UNIVERSITY PARK TAXI RANK TO	TURN RIG	HT TO N3, TURN LEFT TO HOWICK AVENUE,
12.7	FROM BERGVILLE TAXI RANK, STRAIGHT WITH RIGHT TO TATHAM ROAD, TURN TO KINGSWAY RIGHT TO N5, TURN LEFT N3, STRAIGHT JOIN I STREET, RIGHT TO VON WELLEIG, TURN LEFT RIGHT TO DEVILLIERS STREET, STRAIGHT TO F AND RETURN TO THE SAME ROUTE.	', AND TUF W2, LEFT TO JEPPE	RN RIGHT TO P340. TURN RIGHT TO R74, TURN TO HORROW ROAD, LEFT TO UNDERSON STREET,RIGHT INTO RESSICK STREET, TURN
12.8	BERGVILLE TO VEREENIGING FROM BERGVILLE TAXI RANK STRAIGHT WITH RIGHT TO TATHAM ROAD, TURN RIGHT TO KING TURN LEFT TMC KECHEN STREET, TURN LEFT STREET, TURN TO WARDEN STREET, JOIN N3, STREET, TURN TO R86, JOIN VOORTREKKER S RIGHT TO UNION STREET, LEFT TO STANLEY S RETURN ON THE SAME ROUTE.	GSWAY, T TO PERC` TURN LEF TREET, TU	URN RIGHT TO P340, TURN RIGHT TO N5, Y STREET, TURN RIGHT TO ALEXANDER T TO R54, STRAIGHT TO R42, JOIN HOUTKOP JRN LEFT TO BEACONSFIELD STREET, TURN

1) 3) 5)	Applicant: B ID NO. 77060 Association: ASS. Existing Lice	25948089 HLUHLUWE L.AND L.DIST. TAXI OWNERS Ence Holder: NOT APPLICABLE	2) 4) 6)	Gazette Number: LGR Applicant Address: PO BOX 236 HLUHLUWE 3960 Existing Licence Hold	
7)	ID NO. NOT A	ication: NEW OPERATING LICENCE	8)	NOT APPLICABLE Operating Licence No	umber: NOTAVAILABLE
9)	Vehicle Type	: MINIBUS	10)	1 X 15 (SEATED) + 0 ((STANDING)
11)		(HANYAKUDE	,		· · · ·
12.1		HLUWE TAXI RANK TO POINT WITHIN THE DOWN OF PASSENGERS EN ROUTE.	PR0\	INCE OF KZN ONLY. N	NO PICKING UP OR
12.2	HLUHLUV	VE TO MTUBATUBA.			
	ROAD, PA	UHLUWE TOWN, TURN RIGHT INTO R22 RO ASS BUSHLANDS AREA, MFEKAYI, CHARTE AD TO MTUBATUBA TOWN TAXI RANK AND	RS CI	REEK, SHIKISHELA AR	EA, TURN LEFT ONTO
12.3	HLUHLUV	VE TO EMPANGEN.			
	PROCEEI ROAD, PF TURN RIC	I FROM HLUHLUWE TURN RIGHT ONTO R22 ROAD PASS MKONGE FARM, TURN LEFT ONTO N2 ROAD PROCEED TO MTUBA, KWAMSANE, MFOLOZI, MBONAMBI AREA, TURN RIGHT ONTO D249 NSELENI ROAD, PROCEED ONTO D342 ROAD, RICHARDSBAY, TURN RIGHT ONTO N2 ROAD, PASS NSEZI RIVER, TURN RIGHT ONTO R102 ROAD, PASS EMPANGENI RAIL AND BACK.			ONTO D249 NSELENI
	HLUHLU	WE - DURBAN.			
	FROM HI DLANGEZ TO DOKC ROAD MA ROAD, PF PROCEEI ROCKS, F	2207TM2206LS10146451,KZNBRCEMP000054632 FROM HLUHLUWE TOWN, USING THE SAME ROUTE AS ABOVE ON N2 ROAD, PASS EMPANGENI RAIL, DLANGEZWA, ON R102 ROAD PASS MTHUNZINI TURN LEFT ONTO R66 ROAD, GINGINDLOVU PROCEED TO DOKODWENI, TURN RIGHT ONTO N2 ROAD, TURN LEFT TO TUGELA PLAZA AND RIGHT ONTO 258 ROAD MADADENI, PROCEED TO N2 ROAD, TURN RIGHT ONTO R74 ROAD, TURN RIGHT ONTO D233 ROAD, PROCEED ONTO R102 ROAD, PASS ESHAKA VILLAGE, PROCEED ONTO M4 ROAD BALLITO, PROCEED ONTO N2 ROAD, PASS M43 ROAD TONGAAT, TURN LEFT ONTO M41 ROAD, UMHLANGA ROCKS, RIGHT TO M17 ROAD BEREA CENTRE AND BACK. 2207TM22077Z10146452,KZNBRCEMP000056433			
	HLUHLUV	VE TO MKUZE			
		UHLUWE TOWN, TURN ONTO R22 ROAD, T GA, BAYALA, TURN RIGHT TO MKHUZE TA			PASS NGWENI,
	HLUHLUV	VE - GAUTENG.			
	FROM HL PONGOL TURN LEI PROCEEI CLEVELA	2207TM1205GJ10146453,KZNBRCEMP0000056434 FROM HLUHLUWE TOWN, TURN RIGHT ONTO R22 ROAD, TURN RIGHT ONTO N2 ROAD, PASS MKUZE, PONGOLA, PIET RETIEF, PROCEED ONTO R29 ROAD, PASS EMELO, BETHAL, KINROSS, LEANDRA, TURN LEFT ONTO R29 ROAD, TURN RIGHT ONTO N17 ROAD, PASS SPRINGS, BRAKPAN TOLL PLAZA, PROCEED AND PASS GERMISTON, TURN LEFT ONTO N3 ROAD, TURN LEFT ONTO N17 ROAD PASS CLEVELAND, TURN LEFT ONTO RISSIK STREET, TURN RIGHT ONTO DEVILLIERS STREET, LEFT ONTO WANDERERS STREET, ENTERING PARK CITY RANK AND RETURN.			
12.4	DLANGEZ TO DOKO ROAD MA ROAD, PF PROCEEL	FROM HLUHLUWE TOWN, USING THE SAME ROUTE AS ABOVE ON N2 ROAD, PASS EMPANGENI RAIL, DLANGEZWA, ON R102 ROAD PASS MTHUNZINI TURN LEFT ONTO R66 ROAD, GINGINDLOVU PROCEED TO DOKODWENI, TURN RIGHT ONTO N2 ROAD, TURN LEFT TO TUGELA PLAZA AND RIGHT ONTO 258 ROAD MADADENI, PROCEED TO N2 ROAD, TURN RIGHT ONTO R74 ROAD, TURN RIGHT ONTO D233 ROAD, PROCEED ONTO R102 ROAD, PASS ESHAKA VILLAGE, PROCEED ONTO M4 ROAD BALLITO, PROCEED ONTO N2 ROAD, PASS M43 ROAD TONGAAT, TURN LEFT ONTO M41 ROAD, UMHLANGA ROCKS, RIGHT TO M17 ROAD BEREA CENTRE AND BACK			

	transport	GAZETTE
2	Department:	
R	Transport	LGKZNG64-2017-
	Province of KwaZulu-Natal	MAR
		REGION: ALL
12.5	FROM HLUHLUWE TOWN, TURN ONTO R22 ROAD, TURN LEFT ONT MHLOSINGA, BAYALA, TURN RIGHT ONTO ROAD TO MKHUZI	
12.6	FROM HLUHLUWE TOWN, TURN RIGHT ONTO R22 ROAD, TURN RIG PONGOLA, PIET RETIEF, PROCEED ONTO R29 ROAD, PASS EMELO TURN LEFT ONTO R29 ROAD, TURN RIGHT ONTO N17 ROAD, PASS PROCEED AND PASS GERMISTON, TURN LEFT ONTO N3 ROAD, TU CLEVELAND, TURN LEFT ONTO RISSIK STREET, TURN RIGHT ONTO WANDERERS STREET, ENTERING PARK CITY RANK AND RETURN	, BETHAL, KINROSS, LEANDRA, SPRINGS, BRAKPAN TOLL PLAZA, RN LEFT ONTO N17 ROAD PASS
12.7	NHLWATHI TO HLUHLUWE TAXI RANK.	
	FROM NHLWATHI CLINIC P451 ROAD PASS TEBHA, MATSHAMHLOP P475 PASS ZIBAYENI TRIBAL, NGODINI AREA AND PASS ZIFUNDEN NGANWINI ONTO R22 ROAD PASS SIMOLO AREA TREE LODGE UMZ PROCEED AND PASS MKONGE FARM TO HLUHLUWE TAXI RANK A	I MACABUZELA AND TURN LEFT AT ZINENE RIVER AND CROSS N2 ROAD
12.8	HLUHLUWE TAXI RANK TO HLABISA.	
	FROM HLUHLUWE TAXI RANK TURN RIGHT TO PROCEED TO R22 R CROSS N2 ROAD PASS TREE LODGE KWASIMOLO AND TURN RIGH ZIEUNDENI SCHOOL NGOODINI AREA, EZIBAYENI TRIBAL, PASS KV TURN LEFT ONTO P475 PASS NHLWATHI CLINIC, PROCEED AND PA WELA RIVER AND INZIMANENI RIVER PROCEED PASS HLABISA HO RETURN THE SAME ROUTE.	IT ONTO P475 ROAD PASS VESAMATHONGA, KWATEBA AND ASS SOKESIMBONE STORE CROSS
12.9	HLUHLUWE TAXI RANK TO NONGOMA TAXI RANK.	
	FROM HLUHLUWE TURN RIGHT TO R22 ROAD PASS MKONGE FARM LODGE TURN RIGHT ONTO P475 ROAD PASS ZIFUNDENI NGODINI / MTHWADLANA STORE, EVUKANE AREA CROSS IWELA RIVER AND ROAD PASS MVULAZI AREA, BHEKUMTHETHWA, IMONA RIVER TO I TO THE SAME ROUTE.	AREA ZIBAYENI TRIBAL, PROCEED TURN RIGHT ONTO R618
12.10	HLUHLUWE TO MBAZWANE TAXI RANK.	
	FROM HLUHLUWE TAXI RANK TURN LEFT ONTO R22 ROAD PASS H PROCEED ONTO R22 ROAD. PASS FALSE BAY, KWAKAAS, MDUKU, MKUZE RIVER PROCEED ONTO R22 ROAD TO MBAZWANE TAXI RA ROUTE.	, AND MNQOBOKAZI PASS LOWER
12.11	.MNQOBOKAZI TO HLUHLUWE TAXI RANK	
	FROM MNQOBOKAZI INTO R22 ROAD PASS KWAGIBA SCHOOL, EM MAKHASA TRIBAL, PROCEED AND PASS ISIBHIAYI RIVER, KWAKAA TOWN AND RETURN TO THE SAME ROUTE.	
12.12	NOMPONDO TO HLUHLUWE TAXI RANK.	
	FROM NOMPONDO STORE ONTO D856 PASS NCEMANE TURN ONT MAZINYWENI, KWABHEJANE, MGANWINI, KWASIMOLO AND CROSS LODGE AND CROSS N2 ROAD MKONGE FARM TO HLUHLUWE AND	UM ZINENE RIVER PASS TREE

		transport		GAZETTE	
2		Department: Transport		LGKZNG64-2017- MAR	
	ALCONOMIC SALES	Province of KwaZulu-Natal		REGION: ALL	
1)	Application	Number: APP0086364	2)	Gazette Number: LGKZNG64-2017-MAR	
3)	Applicant: A ID NO. 48110 Association ASS.		4)	Applicant Address: PO BOX 10 HLUHLUWE 3960	
5)		ence Holder: NOT APPLICABLE APPLICABLE	6)	Existing Licence Holder Address: NOT APPLICABLE	
7)	Type of appl	lication: NEW OPERATING LICENCE	8)	Operating Licence Number: NOTAVAILABLE	Ξ
9)	Vehicle Type		10)	1 X 13 (SEATED) + 0 (STANDING)	
11)	Region: UM	KHANYAKUDE			
12.'	-	JHLUWE TAXI RANK TO POINT WITHIN THE DOWN OF PASSENGERS EN ROUTE.	PRO\	VINCE OF KZN ONLY. NO PICKING UP OR	
12.2	2 HLUHLU\	NE TO MTUBATUBA.			
	ROAD, P		RS C	PASS MKONGE FARM, TURN LEFT ONTO N2 REEK, SHIKISHELA AREA, TURN LEFT ONTO URN USING THE SAME ROUTE.	
12.3	B HLUHLU	WE TO EMPANGEN.			
	PROCEE ROAD, PI	I FROM HLUHLUWE TURN RIGHT ONTO R22 ROAD PASS MKONGE FARM, TURN LEFT ONTO N2 ROAD PROCEED TO MTUBA, KWAMSANE, MFOLOZI, MBONAMBI AREA, TURN RIGHT ONTO D249 NSELENI ROAD, PROCEED ONTO D342 ROAD, RICHARDSBAY, TURN RIGHT ONTO N2 ROAD, PASS NSEZI RIVER, TURN RIGHT ONTO R102 ROAD, PASS EMPANGENI RAIL AND BACK.			
	HLUHLU	WE - DURBAN.			
	2207TM2206LS10146451,KZNBRCEMP000054632 FROM HLUHLUWE TOWN, USING THE SAME ROUTE AS ABOVE ON N2 ROAD, PASS EMPANGENI RAIL, DLANGEZWA, ON R102 ROAD PASS MTHUNZINI TURN LEFT ONTO R66 ROAD, GINGINDLOVU PROCEED TO DOKODWENI, TURN RIGHT ONTO N2 ROAD, TURN LEFT TO TUGELA PLAZA AND RIGHT ONTO 258 ROAD MADADENI, PROCEED TO N2 ROAD, TURN RIGHT ONTO R74 ROAD, TURN RIGHT ONTO D233 ROAD, PROCEED ONTO R102 ROAD, PASS ESHAKA VILLAGE, PROCEED ONTO M4 ROAD BALLITO, PROCEED ONTO N2 ROAD, PASS M43 ROAD TONGAAT, TURN LEFT ONTO M41 ROAD, UMHLANGA ROCKS, RIGHT TO M17 ROAD BEREA CENTRE AND BACK. 2207TM22077Z10146452,KZNBRCEMP000056433			ED	
	HLUHLU	NE TO MKUZE			
		FROM HLUHLUWE TOWN, TURN ONTO R22 ROAD, TURN LEFT ONTO N2 ROAD, PASS NGWENI, MHLOSINGA, BAYALA, TURN RIGHT TO MKHUZE TAXI RANK AND BACK.			
	HLUHLU	WE - GAUTENG.			
	FROM HL PONGOL TURN LE PROCEE CLEVELA	2207TM1205GJ10146453,KZNBRCEMP0000056434 FROM HLUHLUWE TOWN, TURN RIGHT ONTO R22 ROAD, TURN RIGHT ONTO N2 ROAD, PASS MKUZE, PONGOLA, PIET RETIEF, PROCEED ONTO R29 ROAD, PASS EMELO, BETHAL, KINROSS, LEANDRA, TURN LEFT ONTO R29 ROAD, TURN RIGHT ONTO N17 ROAD, PASS SPRINGS, BRAKPAN TOLL PLAZA, PROCEED AND PASS GERMISTON, TURN LEFT ONTO N3 ROAD, TURN LEFT ONTO N17 ROAD PASS CLEVELAND, TURN LEFT ONTO RISSIK STREET, TURN RIGHT ONTO DEVILLIERS STREET, LEFT ONTO WANDERERS STREET, ENTERING PARK CITY RANK AND RETURN.			,
12.4	DLANGE TO DOKO ROAD MA ROAD, PI PROCEE	FROM HLUHLUWE TOWN, USING THE SAME ROUTE AS ABOVE ON N2 ROAD, PASS EMPANGENI RAIL, DLANGEZWA, ON R102 ROAD PASS MTHUNZINI TURN LEFT ONTO R66 ROAD, GINGINDLOVU PROCEED TO DOKODWENI, TURN RIGHT ONTO N2 ROAD, TURN LEFT TO TUGELA PLAZA AND RIGHT ONTO 258 ROAD MADADENI, PROCEED TO N2 ROAD, TURN RIGHT ONTO R74 ROAD, TURN RIGHT ONTO D233 ROAD, PROCEED ONTO R102 ROAD, PASS ESHAKA VILLAGE, PROCEED ONTO M4 ROAD BALLITO, PROCEED ONTO N2 ROAD, PASS M43 ROAD TONGAAT, TURN LEFT ONTO M41 ROAD, UMHLANGA ROCKS, RIGHT TO M17 ROAD BEREA CENTRE AND BACK		ED	

	transport	GAZETTE
2	Department:	
R	Transport	LGKZNG64-2017-
	Province of KwaZulu-Natal	MAR
		REGION: ALL
12.5	FROM HLUHLUWE TOWN, TURN ONTO R22 ROAD, TURN LEFT ONTO MHLOSINGA, BAYALA, TURN RIGHT ONTO ROAD TO MKHUZE	
12.6	FROM HLUHLUWE TOWN, TURN RIGHT ONTO R22 ROAD, TURN RIG PONGOLA, PIET RETIEF, PROCEED ONTO R29 ROAD, PASS EMELO, TURN LEFT ONTO R29 ROAD, TURN RIGHT ONTO N17 ROAD, PASS PROCEED AND PASS GERMISTON, TURN LEFT ONTO N3 ROAD, TUF CLEVELAND, TURN LEFT ONTO RISSIK STREET, TURN RIGHT ONTO WANDERERS STREET, ENTERING PARK CITY RANK AND RETURN	, BETHAL, KINROSS, LEANDRA, SPRINGS, BRAKPAN TOLL PLAZA, RN LEFT ONTO N17 ROAD PASS
12.7	NHLWATHI TO HLUHLUWE TAXI RANK.	
	FROM NHLWATHI CLINIC P451 ROAD PASS TEBHA, MATSHAMHLOP P475 PASS ZIBAYENI TRIBAL, NGODINI AREA AND PASS ZIFUNDENI NGANWINI ONTO R22 ROAD PASS SIMOLO AREA TREE LODGE UMZ PROCEED AND PASS MKONGE FARM TO HLUHLUWE TAXI RANK AI	I MACABUZELA AND TURN LEFT AT ZINENE RIVER AND CROSS N2 ROAD
12.8	HLUHLUWE TAXI RANK TO HLABISA.	
	FROM HLUHLUWE TAXI RANK TURN RIGHT TO PROCEED TO R22 R CROSS N2 ROAD PASS TREE LODGE KWASIMOLO AND TURN RIGH ZIEUNDENI SCHOOL NGOODINI AREA, EZIBAYENI TRIBAL, PASS KW TURN LEFT ONTO P475 PASS NHLWATHI CLINIC, PROCEED AND PA WELA RIVER AND INZIMANENI RIVER PROCEED PASS HLABISA HOS RETURN THE SAME ROUTE.	T ONTO P475 ROAD PASS VESAMATHONGA, KWATEBA AND ASS SOKESIMBONE STORE CROSS
12.9	HLUHLUWE TAXI RANK TO NONGOMA TAXI RANK.	
	FROM HLUHLUWE TURN RIGHT TO R22 ROAD PASS MKONGE FARM LODGE TURN RIGHT ONTO P475 ROAD PASS ZIFUNDENI NGODINI A MTHWADLANA STORE, EVUKANE AREA CROSS IWELA RIVER AND F ROAD PASS MVULAZI AREA, BHEKUMTHETHWA, IMONA RIVER TO M TO THE SAME ROUTE.	AREA ZIBAYENI TRIBAL, PROCEED TURN RIGHT ONTO R618
12.10	HLUHLUWE TO MBAZWANE TAXI RANK.	
	FROM HLUHLUWE TAXI RANK TURN LEFT ONTO R22 ROAD PASS H PROCEED ONTO R22 ROAD. PASS FALSE BAY, KWAKAAS, MDUKU, MKUZE RIVER PROCEED ONTO R22 ROAD TO MBAZWANE TAXI RA ROUTE.	AND MNQOBOKAZI PASS LOWER
12.11	.MNQOBOKAZI TO HLUHLUWE TAXI RANK	
	FROM MNQOBOKAZI INTO R22 ROAD PASS KWAGIBA SCHOOL, EMA MAKHASA TRIBAL, PROCEED AND PASS ISIBHIAYI RIVER, KWAKAAS TOWN AND RETURN TO THE SAME ROUTE.	
12.12	NOMPONDO TO HLUHLUWE TAXI RANK.	
	FROM NOMPONDO STORE ONTO D856 PASS NCEMANE TURN ONTO MAZINYWENI, KWABHEJANE, MGANWINI, KWASIMOLO AND CROSS LODGE AND CROSS N2 ROAD MKONGE FARM TO HLUHLUWE AND I	UM ZINENE RIVER PASS TREE

		transport Department: Transport Province of KwaZulu-Natal		GAZETTE LGKZNG64-2017- MAR REGION: ALL
1)	Application N	lumber: APP0086368	2)	Gazette Number: LGKZNG64-2017-MAR
3)	Applicant: NE ID NO. 41093 Association:		4)	Applicant Address: P O BOX 221 VRYHEID KWAZULU NATAL
				3100
5)	Existing Lice ID NO. NOT A	nce Holder: NOT APPLICABLE PPLICABLE	6)	Existing Licence Holder Address: NOT APPLICABLE
7)	Type of appli	cation: NEW OPERATING LICENCE	8)	Operating Licence Number: NOTAVAILABLE
9)	Vehicle Type	MINIBUS	10)	1 X 15 (SEATED) + 0 (STANDING)
11)	Region: ZULL	JLAND		
12.1	RIGHT IN			LAZA TAXI RANK INTO CHURCH STREET, TURN THE SAME ROAD AND TURN LEFT INTO
12.2	FROM VR JOIN P34/ AND RETU CONDITIC	4 CONTINUE WITH THE SAME ROAD AN JRN. IN: JP OR SETTING DOWN OF PASSENGER	ID TURN	ET, CONTINUE WITH THE SAME ROAD AND LEFT INTO D349 TO ZUNGWINI TAXI RANK PERMITTED AT RANKS AND AUTHORISED

		transport Department: Transport Province of KwaZulu-Natal		GAZETTE LGKZNG64-2017- MAR REGION: ALL
1)	Application N	Number: APP0086372	2)	Gazette Number: LGKZNG64-2017-MAR
3)	Applicant: T ID NO. 65082 Association:		4)	Applicant Address: P.O BOX 397 BERGVILLE KWAZULU-NATAL 2250
5)	Existing Licence Holder: NOT APPLICABLE ID NO. NOT APPLICABLE		6)	Existing Licence Holder Address: NOT APPLICABLE
7)	Type of appli	cation: NEW OPERATING LICENCE	8)	Operating Licence Number: NOTAVAILABLE
9)	Vehicle Type	: MINIBUS	10)	1 X 15 (SEATED) + 0 (STANDING)
11)	Region: UTH	UKELA		
12.1				EFT TO P10-2, TURN LEFT TO P11-1, TURN RANK AND RETURN TO THE SAME ROUTE.
12.2	SHARRAT TURN LEF	STREET, TURN RIGHT TO TATHAM RC	DAD, TURI LEFT TO	STRAIGHT WITH HIGH STREET, TURN LEFT TO N LEFT TO KINGSWAY, TURN RIGHT TO P340, PHUTHADITJABA, TURN LEFT TO MONOR RN ON THE SAME ROUTE.
12.3	RIGHT TO RIGHT TO TO LYLLE) SHARRAT STREET, TURN RIGHT TO S) P340, TURN RIGHT TO P30, TURN LEF L STREET, JOIN CROWSHAW STREET GHT INTO ALLEN STREET, TURN LEFT	OUTH ST T TO P11- AND JOIN	NK STRAIGHT WITH HIGH STREET, TURN REET, TURN LEFT TO KINGSWAY, TURN -1, TURN RIGHT TO KING STREET, TURN LEFT I NEWCASTLE ROAD, JOIN N11, STRAIGHT, ASTLE TAXI RANK AND RETURN ON THE

		transport Department: Transport Province of KwaZulu-Natal		GAZETTE LGKZNG64-2017- MAR REGION: ALL
1)	Application	Number: APP0086375	2)	Gazette Number: LGKZNG64-2017-MAR
3)	Applicant: E ID NO. 7311 Association		4)	Applicant Address: P O BOX 397 BERGVILLE KWAZULU NATAL
				3350
5)		ence Holder: NOT APPLICABLE APPLICABLE	6)	Existing Licence Holder Address: NOT APPLICABLE
7)	Type of app	lication: NEW OPERATING LICENCE	8)	Operating Licence Number: NOTAVAILABLE
9)	Vehicle Typ	e: MINIBUS	10)	1 X 15 (SEATED) + 0 (STANDING)
11)	Region: UTI	HUKELA		
12.1	RIGHT T	UKUZA TAXI RANK, TURN LEFT TO D137 O P304, TURN LEFT TO KINGSWAY, AND , LEFT TO BERGVILLE TAXI RANK AND R	TURN RI	RIGHT TO P288, TURN LEFT TO D1375, TURN GHT TO TATHAM ROAD, LEFT TO WEST
12.2	RIGHT T RIGHT T TO LYLL	O SHARRAT STREET, TURN RIGHT TO S O P340, TURN RIGHT TO P30, TURN LEF EL STREET, JOIN CROWSHAW STREET, GHT INTO ALLEN STREET, TURN LEFT	OUTH ST T TO P11 AND JOIN	NK STRAIGHT WITH HIGH STREET, TURN REET, TURN LEFT TO KINGSWAY, TURN -1, TURN RIGHT TO KING STREET, TURN LEFT I NEWCASTLE ROAD, JOIN N11, STRAIGHT, ASTLE TAXI RANK AND RETURN ON THE
12.3	RIGHT T RIGHT T STREET RIGHT T	O TATHAM ROAD, TURN TO KINGSWAY, O N5, TURN LEFT N3, STRAIGHT JOIN N , RIGHT TO VON WELLEIG, TURN LEFT T	AND TUF 12, LEFT T O JEPPE	EET, TURN LEFT TO SHARRAT STREET, TURN RN RIGHT TO P340. TURN RIGHT TO R74, TURN TO HORROW ROAD, LEFT TO UNDERSON STREET,RIGHT INTO RESSICK STREET, TURN TAXI RANK IN JOHANNESBURG AND DIRECT

-

1		transport		GAZETTE
2		Department: Transport Province of KwaZulu-Natal		LGKZNG64-2017- MAR
				REGION: ALL
1)	Application	n Number: APP0086376	2)	Gazette Number: LGKZNG64-2017-MAR
3)	ID NO. 731	BM ZWANE 1125601082 n: BERGVILLE TAXI ASSOCIATION	4)	Applicant Address: P O BOX 397 BERGVILLE KWAZULU NATAL
				3350
5)		cence Holder: NOT APPLICABLE T APPLICABLE	6)	Existing Licence Holder Address: NOT APPLICABLE
7)	Type of ap	plication: NEW OPERATING LICENCE	8)	Operating Licence Number: NOTAVAILABLE
9)	Vehicle Ty	pe: MINIBUS	10)	1 X 15 (SEATED) + 0 (STANDING)
11)	Region: UT	THUKELA		
12.1	RIGHT	DUKUZA TAXI RANK, TURN LEFT TO D137 TO P304, TURN LEFT TO KINGSWAY, ANI T, LEFT TO BERGVILLE TAXI RANK AND F	D TURN RI	RIGHT TO P288, TURN LEFT TO D1375, TURN GHT TO TATHAM ROAD, LEFT TO WEST
12.2	RIGHT ⁻ RIGHT ⁻ TO LYLI	TO SHARRAT STREET, TURN RIGHT TO S TO P340, TURN RIGHT TO P30, TURN LEF LEL STREET, JOIN CROWSHAW STREET RIGHT INTO ALLEN STREET, TURN LEFT	SOUTH ST T TO P11- AND JOIN	NK STRAIGHT WITH HIGH STREET, TURN REET, TURN LEFT TO KINGSWAY, TURN 1, TURN RIGHT TO KING STREET, TURN LEFT NEWCASTLE ROAD, JOIN N11, STRAIGHT, ASTLE TAXI RANK AND RETURN ON THE
12.3	RIGHT ⁻ RIGHT ⁻ STREE RIGHT ⁻	TO TATHAM ROAD, TURN TO KINGSWAY TO N5, TURN LEFT N3, STRAIGHT JOIN N T, RIGHT TO VON WELLEIG, TURN LEFT	΄, AND TUR M2, LEFT Τ TO JEPPE	EET, TURN LEFT TO SHARRAT STREET, TURN N RIGHT TO P340. TURN RIGHT TO R74, TURN O HORROW ROAD, LEFT TO UNDERSON STREET,RIGHT INTO RESSICK STREET, TURN TAXI RANK IN JOHANNESBURG AND DIRECT

	transport Department: Transport Province of KwaZulu-Natal		GAZETTE LGKZNG64-2017- MAR REGION: ALL
1)	Application Number: APP0086379	2)	Gazette Number: LGKZNG64-2017-MAR
3)	Applicant: KL HLONGWANE ID NO. 6909055842088 Association: BERGVILLE TAXI ASSOCIATION	4)	Applicant Address: P O BOX 397 BERGVILLE KWAZULU-NATAL 3350
5)	Existing Licence Holder: NOT APPLICABLE ID NO. NOT APPLICABLE	6)	Existing Licence Holder Address: NOT APPLICABLE
7)	Type of application: NEW OPERATING LICENCE	8)	Operating Licence Number: NOTAVAILABLE
9)	Vehicle Type: MINIBUS	10)	1 X 15 (SEATED) + 0 (STANDING)
11)	Region: UTHUKELA		
12.1	FROM STULWANE TAXI RANK STRAIGHT WITH D1 TURN TO P11-1, TURN RIGHT TO WEST STREET, 1 ON THE SAME ROUTE.		

			transpor Department: Transport Province of Kw				GAZETTE LGKZNG64-2017- MAR REGION: ALL
1)	Ар	plication N	lumber: APP008	6380	2)	Gazette Number: LG	KZNG64-2017-MAR
3)	ID As:	NO. 35061		AXI ASSSOCIATION (PORT	4)	Applicant Address: P O BOX 1407 PORTSHEPSTON 4240	
5)			nce Holder: NO ⁻ PPLICABLE	T APPLICABLE	6)	Existing Licence Hol NOT APPLICABLE	lder Address:
7)	Ту	pe of appli	cation: NEW OF	ERATING LICENCE	8)	Operating Licence N	umber: NOTAVAILABLE
9)	Ve	hicle Type	: MINIBUS		10)	1 X 21 (SEATED) + 0	(STANDING)
11)	Re	gion: UGU	-OGWINI				
12.1		UMKOMA BROOK S	AS, AMANZIMTC TREET 61, AND	G RYDER STREET JOININ ITI JOINING JOURNEY RO RETURN TO PORT SHEPS RANK RYDER STREET.	AD TO	OFF LOAD ISIPHINGC	, REUNION, WEMA TO
12.2	1	2. PORT S	HEPSTONE TO	UMZINTO			
		ROAD TO	UMZINTO TAXI	RANK ALONG RYDER STR RANK RETURN TO PORT PORT SHEPSTONE TAXI	SHEPS		
12.3		PORT SHI	EPSTONE TO M	ΤΑΤΑ			
	PORT SHEPSTONE TAXI RANK TO MANDELA DRIVE ALONG N2 IZINGOLWENI- HARDING- KOKSTAD OFF LOAD MT AYLIFF, QUMBU, TSOLO, MT FREE TO UMTATA TO MADERIA STREET, AND RETURN TO PORT SHEPSTONE. OFF LOAD PADDOCK, MURCHISON, BOBOYI, MARBURG BATES DIRECT TO PORT SHEPSTONE TAXI RANK.						, AND RETURN TO PORT
12.4		4. PORT S	HEPSTONE TO	JOHANNESBURG.			
		WINKELS	PRUIT TO UMBL ARROW ROAD, J	RANK TO RYDER STREET IMBULU TO PIETERMARIT ANDERSON STREET TO V	ZBURG	G TO N3 WEST JOHAN	INESBURG, INTO AND
12.5		-		RANK TO POINT WITHIN T ENGERS EN ROUTE.	THE PR	OVINCE OF KZN ONL	Y. NO PICKING UP OR

		Cransport Department: Transport Province of KwaZulu-Natal		GAZETTE LGKZNG64-2017- MAR REGION: ALL
1)	Application Nu	mber: APP0086388	2)	Gazette Number: LGKZNG64-2017-MAR
3)	Applicant: NG ID NO. 7505138 Association: B		4)	Applicant Address: PO BOX 397 BERGVILLE KWAZULU-NATAL 3350
5)	Existing Licent ID NO. NOT AP	ce Holder: NOT APPLICABLE PLICABLE	6)	Existing Licence Holder Address: NOT APPLICABLE
7)	Type of applica	ation: NEW OPERATING LICENCE	8)	Operating Licence Number: NOTAVAILABLE
9)	Vehicle Type:	MINIBUS	10)	1 X 15 (SEATED) + 0 (STANDING)
11)	Region: UTHU	KELA		
12.1	FROM BETH A1335, TUR	N INTO D443, RETURN TO P341, TUR ATHAM ROAD, LEFT TO WEST STRE	N TO P30,	TO A1468, TURN BACK TO P341, TURN TO TURN LEFT TO P340, RIGHT TO KINGSWAY, TO BERGVILLE TAXI RANK AND RETURN ON
12.2	RIGHT TO T RIGHT TO N STREET, RI RIGHT TO D	ATHAM ROAD, TURN TO KINGSWAY 15, TURN LEFT N3, STRAIGHT JOIN N GHT TO VON WELLEIG, TURN LEFT T	, AND TUF //2, LEFT T FO JEPPE	EET, TURN LEFT TO SHARRAT STREET, TURN IN RIGHT TO P340. TURN RIGHT TO R74, TURN O HORROW ROAD, LEFT TO UNDERSON STREET,RIGHT INTO RESSICK STREET, TURN TAXI RANK IN JOHANNESBURG AND DIRECT

		ransport epartment: ransport rovince of KwaZulu-Natal		GAZETTE LGKZNG64-2017- MAR REGION: ALL
1)	Application Nu	mber: APP0086395	2)	Gazette Number: LGKZNG64-2017-MAR
3)	Applicant: M.M ID NO. 5003165 Association: ES		4)	Applicant Address: P.O BOX 1160 ESTCOURT KWAZULU-NATAL 3310
5)	Existing Licence ID NO. NOT API	e Holder: NOT APPLICABLE PLICABLE	6)	Existing Licence Holder Address: NOT APPLICABLE
7)	Type of applica	tion: NEW OPERATING LICENCE	8)	Operating Licence Number: LGKZN0303000552
9)	Vehicle Type: N	IINIBUS	10)	1 X 15 (SEATED) + 0 (STANDING)
11)	Region: UTHUK	ELA		
12.	ESCOURT P NEWLANDS RICHMOND AND LOAD A ALTERNATI FROM P29 II	ASS UMTSHEZI HIGH SCHÓOL, PROCEE , LOCKSLOY, WEMBEZI TOWNSHIP ALON ROAD, CONNOR STREET, TURN LEFT TO AND RETURN ALONG FORWARD ROUTE	D ALO NG P2 D ALE IN RE	XANDRA STREET INTÓ TAXI RANK OFFLOAD EVERSE.

		transport Department: Transport Province of KwaZulu-Natal	GAZETTE LGKZNG64-2017- MAR REGION: ALL
12.2	CONDITIC	DNS -	
	CONDITIC	DNS/RESTRICTIONS	
		NGERS MAY BE PICKED UP AND / OR SET DOWN ONLY DESIGNATED NKS OR TAXI STOPS, WHICH SHALL EXCLUDE BUS STOPS.	
	VEREEN JOHANN LEAVING	E INBOUND TRIP TO DURBAN, PIETERMARITZBURG, EMPANGENI, NIGING, VRYHEID, LADYSMITH, QWAQWA, NEWCASTLE, AND NESBURG NO PASSENGERS MAY BE PICKED UP ENROUTE FROM G THE MAGISTERIAL OF ESCOURT UNTIL REACHING THE ATION RANK.	
		E RETURN TRIP TO DUNDEE, NO PASSENGERS MAY BE SET DOWN EACHING THE MAGISTERIAL DISTRICT OF ESCOURT.	
	THE WR	OR RANKING ON PRIVATE PROPERTY IS NOT PERMITTED WITHOUT RITTEN PERMISSION OF THE LANDLORD, A COPY OF WHICH MUST PLIED TO THE BOARD BEFORE UPLIFTING THE OPERATING E	
		UT HAVING ENTERED INTO AN AGREEMENT WITH THE OTHER FORS ON A COMMON ROUTE, AS CONTEMPLATED BY SECTION 88	
	PÁŠSEN	F ACT 22 OF 2000, PICKING UP OR SETTING DOWN OF IGERS ON SUCH ROUTE IS NOT PERMITTED. A COPY OF SUCH MENT MUST BE SUPPLIED TO THE BOARD.	
	THAT CA	IKS, WHETHER ON-STREET OR OFF-STREET, ONLY THE TAXIS AN BE ACCOMMODATED IN THE DEMARCATED AREA MAY OCCUPY NK, EXCESS VEHICLES MUST HOLD ELSEWHERE AT DESIGNATED G ARREARS.	
	UPLIFTI PARTIC	PERMITS OR LETTERS OF AUTHORITY MUST BE PRODUCED WHEN NG, IN RESPECT OF ALL RANKS IN MUNICIPAL ARREARS, IN ULAR MAJOR TOWNS AND CITIES AND IN PARTICULAR IN CT OF INTER-PROVINCIAL DESTINATIONS.	
		HICLE MUST BE COVERED BY MOTOR VEHICLE INSURANCE AS S PERSONAL LIABILITY INSURANCE.	
	TO THE FAITH A THE RO TO IT HA INFORM ERROR.	LOCATION OF ANY ROUTE OR PORTION OF HE ROUTE IS SUBJECT CONDITION THAT HAS BEEN APPROVED AND ALLOCATED IN GOOD ND SUCH ROUTE WILL BE INVALID SHOULD IT TRANSPIRE THAT UTE OR PORTION THEREOF WILL, OR HAS CAUSED CONFLICT DUE AVING BEEN APPROVED BASED ON INCORRECT OR FALSE IATION SUPPLIED TO THE BOARD, OR AS A RESULT OF AN IN SUCH INSTANCE THE OPERATING LICENCE MUST BERETURNED BOARD FOR CORRECTION.	

		transport Department: Transport Province of KwaZulu-Natal		GAZETTE LGKZNG64-2017- MAR REGION: ALL
1)	Application N	lumber: APP0086407	2)	Gazette Number: LGKZNG64-2017-MAR
3)	Applicant: W ID NO. 60052 Association:		4)	Applicant Address: PO BOX 397 BERGVILLE KWAZULU-NATAL
				3350
5)	Existing Lice ID NO. NOT A	nce Holder: NOT APPLICABLE NPPLICABLE	6)	Existing Licence Holder Address: NOT APPLICABLE
7)	Type of appli	cation: NEW OPERATING LICENCE	8)	Operating Licence Number: NOTAVAILABLE
9)	Vehicle Type	: MINIBUS	10)	1 X 13 (SEATED) + 0 (STANDING)
11)	Region: UTH	UKELA		
12.1	TURN LEF	T STRAIGHT WITH P304, TURN LEFT IN	TO KING	OSS P304, TURN RIGHT TO A1468 TO P34, SWAY, TURN RIGHT TO TATHAM ROAD, TURN RANK AND RETURN ON THE SAME ROUTE.

			transport Department: Transport Province of KwaZulu-Natal		GAZETTE LGKZNG64-2017- MAR REGION: ALL
1)	Applicat	ion	Number: APP0086417	2)	Gazette Number: LGKZNG64-2017-MAR
3)	ID NO. 4	5102	IN HLONGWANE 215459086 : BERGVILLE TAXI ASSOCIATION	4)	Applicant Address: P.O. BOX 397 BERGVILLE KWAZULU- NATAL
					3350
5)			ence Holder: NOT APPLICABLE APPLICABLE	6)	Existing Licence Holder Address: NOT APPLICABLE
7)	Type of	appl	lication: NEW OPERATING LICENCE	8)	Operating Licence Number: NOTAVAILABLE
9)	Vehicle	Гуре	e: MINIBUS	10)	1 X 19 (SEATED) + 0 (STANDING)
11)	Region:	UTH	IUKELA		
12.1	RETU KING	IRN SW/	, JOIN D1378, TURN RIGHT TO D1379 ANI	D JOIN P	N RIGHT TO A32886 TO RESERVE B AND 288, TURN RIGHT TO P340, TURN LEFT TO ST STREET, LEFT TO BERGVILLE TAXI RANK,
12.2			T STREET, TURN RIGHT TO TATHAM ROA FT TO R712, TURN LEFT TO R57, TURN L	AD, TUR EFT TO	
12.3	RIGH RIGH STRE RIGH	T T(T T(ET, T T(O TATHAM ROAD, TURN TO KINGSWAY, A O N5, TURN LEFT N3, STRAIGHT JOIN M2 RIGHT TO VON WELLEIG, TURN LEFT TO	AND TUF 2, LEFT 1 2 JEPPE	EET, TURN LEFT TO SHARRAT STREET, TURN RN RIGHT TO P340. TURN RIGHT TO R74, TURN TO HORROW ROAD, LEFT TO UNDERSON STREET,RIGHT INTO RESSICK STREET, TURN Y TAXI RANK IN JOHANNESBURG AND DIRECT

-

		transport Department: Transport Province of KwaZulu-Natal		GAZETTE LGKZNG64-2017- MAR REGION: ALL	
1)	Application	Number: APP0086452	2)	Gazette Number: LGKZNG64-2017-MAR	
3)	Applicant: K ID NO. 62053 Association		4)	Applicant Address: P O BOX 397 BERGVILLE KWA-ZULU NATAL 3350	
5)		ence Holder: NOT APPLICABLE APPLICABLE	6)	Existing Licence Holder Address: NOT APPLICABLE	
7)	Type of app	lication: NEW OPERATING LICENCE	8)	Operating Licence Number: NOTAVAILABLE	
9)	Vehicle Type	e: MINIBUS	10)	1 X 12 (SEATED) + 0 (STANDING)	
11)	Region: UTH	IUKELA			
12.1				LEFT TO P10-2, TURN LEFT TO P11-1, TURN RANK AND RETURN TO THE SAME ROUTE.	
12.2	RIGHT TO			IGHT TO P340, LEFT TO KINGSWAY, TURN , TURN LEFT TO BERGVILLE TAXI RANK AND	

		transport Department: Transport Province of KwaZulu-Natal		GAZETTE LGKZNG64-2017- MAR REGION: ALL	
1)	Application I	Number: APP0086458	2)	Gazette Number: LGKZNG64-2017-MAR	
·	Applicant: No ID NO. 57031 Association:		4)	Applicant Address: P O BOX 863 EMPANGENI 3880	
5)	Existing Lice ID NO. NOT A	ence Holder: NOT APPLICABLE APPLICABLE	6)	Existing Licence Holder Address: NOT APPLICABLE	
7)	Type of appl	ication: NEW OPERATING LICENCE	8)	Operating Licence Number: NOTAVAILABLE	
9)	Vehicle Type	: MINIBUS	10)	1 X 15 (SEATED) + 0 (STANDING)	
11)	Region: UTH	UNGULU			
12.1		PROVED A-RANK INTO R34, INTO JOHN F IK, RETURN WITH PASSENGERS.	ROSS H	IGHWAY TO RICHARDSBAY C.B.D. APPROVED	
12.2		PROVED A-RANK INTO R34, INTO R66 IN D RETURN WITH PASSENGERS.	to os	BORN ROAD TO ESHOWE RANK PICK AND	
12.3		PROVED A-RANK INTO R34 INTO PIET RE H RANK PICK AND DROP AND RETURN W		NTO REKENHOLDM INTO VICTORIA STREET TO SSENGERS	
12.4		PROVED A-RANK R34 INTO EAST STREE P AND RETURN WITH PASSENGERS.	T INTO	CHURCH STREET INTO VRYHEID PLAZA PICK	
12.5		PROVED A-RANK INTO R34 INTO NII KER TLE TAXI RANK AND RETURN WITH PASS			
12.6		PROVED A-RANK INTO R34 INTO N11 INT HANNESBURG DIRECT AND RETURN WIT		WANDERERS STREET, PARK CITY TAXI RANK SENGERS.	
12.7		PROVED A-RANK R34, N2, M27, M4, R102 WITH PASSENGERS.	, M17 T	O DURBAN STATION AND PASS BEREA AND	
12.8		PROVED A-RANK R34, R68 FORTH LIOUS ENI WITH PASSENGERS.	BABAN	NANGU INTO NQUTHU TAXI RANK TO	
12.9	FROM AP PASSENC	PROVED A-RANK R34, PIET RETIEF, R220 GERS.	6, P503,	, TO NKANDLA AND RETURN WITH	
12.10		PROVED A-RANK R34, BRYN STREET INT NGINDLOVU AND PROCEED TO MANDEN		BAZAAR HANDSON ROAD, TANNER ROAD, N2 RANK AND RETURN WITH PASSENGERS.	
12.1 [,]	TANNER GREYTO				
12.12	ROAD N2	FROM APPROVE A-RANK R34 BIYELA STREET, BRYN STREET, OK BAZAAR, UNION STREET, Z.S. M ROAD N2 PASS NSELENI INTO R102 PASS MTUBATUBA ALONG P237 PASS HLUHLUWE AND PROCEED TO MKUZE AND RETURN WITH PASSENGERS.			
12.13		RANK TAXI RANK TO POINT WITHIN THE I DOWN OF PASSENGERS EN ROUTE.	PROVIN	ICE OF KZN ONLY. NO PICKING UP OR	

S S	transport Department: Transport Province of KwaZulu-Natal		GAZETTE LGKZNG64-2017- MAR REGION: ALL		
1)	Application Number: APP0086461	2)	Gazette Number: LGKZNG64-2017-MAR		
3)	Applicant: MR NENE ID NO. 6701065621085 Association: BERGVILLE TAXI ASSOCIATION	4)	Applicant Address: P.O. BOX 397 BERGVILLE KWAZULU-NATAL		
			3350		
5)	Existing Licence Holder: NOT APPLICABLE ID NO. NOT APPLICABLE	6)	Existing Licence Holder Address: NOT APPLICABLE		
7)	Type of application: NEW OPERATING LICENCE	8)	Operating Licence Number: NOTAVAILABLE		
9)	Vehicle Type: MINIBUS	10)	1 X 15 (SEATED) + 0 (STANDING)		
11)	Region: UTHUKELA				
12.1	I2.1 FROM MOYENI TAXI RANK, STRAIGHT WITH P288, TURN RIGHT TO KINGSWAY, TURN RIGHT TO TATHAM ROAD, TURN LEFT TO BERGVILLE TAXI RANK AND RETURN ON THE SAME ROUTE.				

		transport Department: Transport Province of KwaZulu-Natal		L	GAZETTE LGKZNG64-2017- MAR REGION: ALL
1) A	pplication N	Number: APP0086463	2)	Gazette Number: LGK	ZNG64-2017-MAR
Í IC	NO . 60021	K BUTHELEZI 95444088 A RANK TAXI ASSOCIATION	4)	Applicant Address: P O BOX 7495 EMPANGENI 3880	
		nce Holder: NOT APPLICABLE APPLICABLE	6)	Existing Licence Hold NOT APPLICABLE	er Address:
7) T	ype of appli	cation: NEW OPERATING LICENCE	8)	Operating Licence Nu	mber: NOTAVAILABLE
9) V	ehicle Type	: MINIBUS	10)	1 X 15 (SEATED) + 0 (\$	STANDING)
11) R	egion: UTH	UNGULU			
12.1		PROVED A-RANK INTO R34, INTO JOHN R K, RETURN WITH PASSENGERS.	OSS H	IGHWAY TO RICHARDS	BAY C.B.D. APPROVED
12.2		PROVED A-RANK INTO R34, INTO R66 INT D RETURN WITH PASSENGERS.	-0 OS	BORN ROAD TO ESHO	WE RANK PICK AND
12.3		PROVED A-RANK INTO R34 INTO PIET RE I RANK PICK AND DROP AND RETURN WI			O VICTORIA STREET TO
12.4		PROVED A-RANK R34 INTO EAST STREET P AND RETURN WITH PASSENGERS.	INTO	CHURCH STREET INTC	VRYHEID PLAZA PICK
12.5		PROVED A-RANK INTO R34 INTO NII KERK TLE TAXI RANK AND RETURN WITH PASSI			& PROCEED TO
12.6		PROVED A-RANK INTO R34 INTO N11 INTO IANNESBURG DIRECT AND RETURN WITH			PARK CITY TAXI RANK
12.7		PROVED A-RANK R34, N2, M27, M4, R102, WITH PASSENGERS.	M17 T	O DURBAN STATION AN	ND PASS BEREA AND
12.8		PROVED A-RANK R34, R68 FORTH LIOUS ENI WITH PASSENGERS.	BABA	NANGU INTO NQUTHU 1	TAXI RANK TO
12.9	FROM AP	PROVED A-RANK R34, PIET RETIEF, R226, SERS.	, P503	TO NKANDLA AND RET	FURN WITH
12.10		PROVED A-RANK R34, BRYN STREET INT NGINDLOVU AND PROCEED TO MANDENI			
12.11	1 FROM APPROVED A-RANK R34, BIYELA STREET, BRYN STREET, OK BAZAAR, HANDSON ROAD, TANNER ROAD, N2, PASS GINGINDLOVU PASS MANDENI PASS TUGELA, MAPHUMULO PASS GREYTOWN ALONG R74 PASS MOOI-RIVER ALONG R622, R103, DIAMOND ROAD, HARDING STREET, ALEXANDER STREET TO ESTCOURT AND RETURN WITH PASSENGERS.				
12.12	ROAD N2	PROVE A-RANK R34 BIYELA STREET, BRY PASS NSELENI INTO R102 PASS MTUBA E AND RETURN WITH PASSENGERS.			
12.13		RANK TAXI RANK TO POINT WITHIN THE P DOWN OF PASSENGERS EN ROUTE.	ROVIN	ICE OF KZN ONLY. NO F	PICKING UP OR

		transport Department: Transport Province of KwaZulu-Natal			GAZETTE LGKZNG64-2017- MAR REGION: ALL
1) A	pplication N	Number: APP0086465	2)	Gazette Number: LG	KZNG64-2017-MAR
	NO . 59030	E MTHONTI 330370084 A RANK TAXI ASSOCIATION	4)	Applicant Address: P O BOX 7495 EMPANGENI 3880	
		ence Holder: NOT APPLICABLE APPLICABLE	6)	Existing Licence Hol NOT APPLICABLE	der Address:
7) T	ype of appli	ication: NEW OPERATING LICENCE	8)	Operating Licence N	umber: NOTAVAILABLE
9) V	ehicle Type	: MINIBUS	10)	1 X 15 (SEATED) + 0	(STANDING)
11) R	egion: UTH	UNGULU			
12.1		PROVED A-RANK INTO R34, INTO JOHN RO K, RETURN WITH PASSENGERS.	OSS H	IGHWAY TO RICHARE	OSBAY C.B.D. APPROVED
12.2		PROVED A-RANK INTO R34, INTO R66 INT D RETURN WITH PASSENGERS.	o os	BORN ROAD TO ESH	OWE RANK PICK AND
12.3		PROVED A-RANK INTO R34 INTO PIET RET H RANK PICK AND DROP AND RETURN WIT			TO VICTORIA STREET TO
12.4		PROVED A-RANK R34 INTO EAST STREET IP AND RETURN WITH PASSENGERS.	INTO	CHURCH STREET INT	O VRYHEID PLAZA PICK
12.5		RANK TAXI RANK TO POINT WITHIN THE PF DOWN OF PASSENGERS EN ROUTE.	ROVIN	ICE OF KZN ONLY. NO	PICKING UP OR
12.6		PROVED A-RANK INTO R34 INTO NII KERK TLE TAXI RANK AND RETURN WITH PASSE			R & PROCEED TO
12.7		PROVED A-RANK INTO R34 INTO N11 INTC HANNESBURG DIRECT AND RETURN WITH			, PARK CITY TAXI RANK
12.8		PROVED A-RANK R34, N2, M27, M4, R102, I WITH PASSENGERS.	M17 T	O DURBAN STATION	AND PASS BEREA AND
12.9		PROVED A-RANK R34, R68 FORTH LIOUS E ENI WITH PASSENGERS.	BABAI	NANGU INTO NQUTHU	I TAXI RANK TO
12.10	FROM AP	PROVED A-RANK R34, PIET RETIEF, R226, GERS.	P503	TO NKANDLA AND RI	ETURN WITH
12.11		PROVED A-RANK R34, BRYN STREET INTC NGINDLOVU AND PROCEED TO MANDENI "			
12.12	2 FROM APPROVED A-RANK R34, BIYELA STREET, BRYN STREET, OK BAZAAR, HANDSON ROAD, TANNER ROAD, N2, PASS GINGINDLOVU PASS MANDENI PASS TUGELA, MAPHUMULO PASS GREYTOWN ALONG R74 PASS MOOI-RIVER ALONG R622, R103, DIAMOND ROAD, HARDING STREET, ALEXANDER STREET TO ESTCOURT AND RETURN WITH PASSENGERS.				
12.13	ROAD N2	PROVE A-RANK R34 BIYELA STREET, BRY PASS NSELENI INTO R102 PASS MTUBAT E AND RETURN WITH PASSENGERS.			

	De Tra	ransport partment: ansport ovince of KwaZulu-Natal			GAZETTE LGKZNG64-2017- MAR
4				Oo-offic Normaliser 10	REGION: ALL
	Application Nun Applicant: O SIE	Iber: APP0086468	2) 4)	Applicant Address:	GKZNG64-2017-MAR
	ID NO. 44070403		-)	P O BOX 70292 EMPANGENI 3880	
	Existing Licence ID NO. NOT APP	Holder: NOT APPLICABLE LICABLE	6)	Existing Licence Ho NOT APPLICABLE	lder Address:
7)	Type of applicat	ion: NEW OPERATING LICENCE	8)	Operating Licence	Number: NOTAVAILABLE
9)	Vehicle Type: M	NIBUS	10)	1 X 14 (SEATED) + 0) (STANDING)
11)	Region: UTHUN	GULU			
12.1		OVED A-RANK INTO R34, INTO JOHN RETURN WITH PASSENGERS.	N ROSS H	IGHWAY TO RICHAR	DSBAY C.B.D. APPROVED
12.2	PROM APPROVED A-RANK INTO R34, INTO R66 INTO OSBORN ROAD TO ESHOWE RANK PICK AND DROP AND RETURN WITH PASSENGERS.				
12.3	FROM APPROVED A-RANK INTO R34 INTO PIET RETIEF INTO REKENHOLDM INTO VICTORIA STREET TO MELMOTH RANK PICK AND DROP AND RETURN WITH PASSENGERS				
12.4		OVED A-RANK R34 INTO EAST STRE ND RETURN WITH PASSENGERS.	EET INTO	CHURCH STREET IN	TO VRYHEID PLAZA PICK
12.5		K TAXI RANK TO POINT WITHIN TH WN OF PASSENGERS EN ROUTE.	E PROVIN	ice of KZN only. No	O PICKING UP OR
12.6		OVED A-RANK INTO R34 INTO NII KE TAXI RANK AND RETURN WITH PA			R & PROCEED TO
12.7		OVED A-RANK INTO R34 INTO N11 II NESBURG DIRECT AND RETURN W			T, PARK CITY TAXI RANK
12.8		OVED A-RANK R34, N2, M27, M4, R1 H PASSENGERS.	02, M17 T	O DURBAN STATION	AND PASS BEREA AND
12.9		OVED A-RANK R34, R68 FORTH LIO WITH PASSENGERS.	US BABAN	NANGU INTO NQUTHI	J TAXI RANK TO
12.10	D FROM APPRO PASSENGER	OVED A-RANK R34, PIET RETIEF, R2 S.	226, P503,	TO NKANDLA AND R	ETURN WITH
12.1 [,]		OVED A-RANK R34, BRYN STREET I NDLOVU AND PROCEED TO MANDE			
12.12					
12.1:	ROAD N2 PA	DVE A-RANK R34 BIYELA STREET, E SS NSELENI INTO R102 PASS MTU ND RETURN WITH PASSENGERS.	-	, - , -	, -

		transport Department: Transport Province of KwaZulu-Natal		LC M	GAZETTE GKZNG64-2017- AR EGION: ALL
1) A	pplication I	Number: APP0086470	2)	Gazette Number: LGKZ	NG64-2017-MAR
´ II	NO . 74071	H MASHIYANE 40407081 A RANK TAXI ASSOCIATION	4)	Applicant Address: P O BOX 8465 EMPANGENI	
		ence Holder: NOT APPLICABLE APPLICABLE	6)	3910 Existing Licence Holde NOT APPLICABLE	r Address:
7) Т	ype of appl	ication: NEW OPERATING LICENCE	8)	Operating Licence Num	Iber: NOTAVAILABLE
9) V	ehicle Type	: MINIBUS	10)	1 X 13 (SEATED) + 0 (S	TANDING)
11) F	legion: UTH				
12.1		PROVED A-RANK INTO R34, INTO JOHN RC IK, RETURN WITH PASSENGERS.	DSS H	IGHWAY TO RICHARDSE	3AY C.B.D. APPROVED
12.2		PROVED A-RANK INTO R34, INTO R66 INT D RETURN WITH PASSENGERS.	o os	BORN ROAD TO ESHOW	E RANK PICK AND
12.3		PROVED A-RANK INTO R34 INTO PIET RET H RANK PICK AND DROP AND RETURN WIT			VICTORIA STREET TO
12.4	-	PROVED A-RANK R34 INTO EAST STREET P AND RETURN WITH PASSENGERS.	INTO	CHURCH STREET INTO	VRYHEID PLAZA PICK
12.5	-	RANK TAXI RANK TO POINT WITHIN THE PF DOWN OF PASSENGERS EN ROUTE.	ROVIN	CE OF KZN ONLY. NO PI	CKING UP OR
12.6	-	PROVED A-RANK INTO R34 INTO NII KERK TLE TAXI RANK AND RETURN WITH PASSE			R PROCEED TO
12.7		PROVED A-RANK INTO R34 INTO N11 INTO HANNESBURG DIRECT AND RETURN WITH			ARK CITY TAXI RANK
12.8		PROVED A-RANK R34, N2, M27, M4, R102, I WITH PASSENGERS.	M17 T	D DURBAN STATION ANI	D PASS BEREA AND
12.9		PROVED A-RANK R34, R68 FORTH LIOUS E ENI WITH PASSENGERS.	BABAN	IANGU INTO NQUTHU TA	AXI RANK TO
12.10	FROM AP PASSENC	PROVED A-RANK R34, PIET RETIEF, R226, GERS.	P503,	TO NKANDLA AND RETU	JRN WITH
12.11					
12.12	2 FROM APPROVED A-RANK R34, BIYELA STREET, BRYN STREET, OK BAZAAR, HANDSON ROAD, TANNER ROAD, N2, PASS GINGINDLOVU PASS MANDENI PASS TUGELA, MAPHUMULO PASS GREYTOWN ALONG R74 PASS MOOI-RIVER ALONG R622, R103, DIAMOND ROAD, HARDING STREET, ALEXANDER STREET TO ESTCOURT AND RETURN WITH PASSENGERS.				
12.13	ROAD N2	PROVE A-RANK R34 BIYELA STREET, BRY PASS NSELENI INTO R102 PASS MTUBAT E AND RETURN WITH PASSENGERS.	-	, - ,	_ , _

×		24	4.4.9.9.9.9.9.4.4				0 A 7 F T F
2			transport Department:				GAZETTE
			Transport				LGKZNG64-2017- MAR
	ANA SISTEMATIC	SUM	Province of KwaZulu-	Natal			REGION: ALL
1)	App	olication N	lumber: APP0086471		2)	Gazette Number: LG	KZNG64-2017-MAR
′	ID N Ass	IO . 66072	OSIZWENI UTRECHT	B.TAXI	4)	Applicant Address: P.O BOX 621 NEWCASTLE 2940	
			nce Holder: NOT APPL PPLICABLE	ICABLE	6)	Existing Licence Hol NOT APPLICABLE	der Address:
7)	Тур	e of appli	cation: NEW OPERATI	NG LICENCE	8)	Operating Licence N	umber: NOTAVAILABLE
9)	Veh	nicle Type	: MINIBUS		10)	1 X 15 (SEATED) + 0	(STANDING)
<u> </u>		gion: AMA					
12.1		OSIZ1, TU HARDWIC	RN LEFT INTO MR483,	, TURN RIGHT INTO HARDING STREET,	ALBEF RIGH	RT WESSELS STREET	T, LEFT INTO KIRKLAND
12.2	ł	FROM OS	IZWENI TOP RANK P20	09 ROAD TO KWA-M	DAKAN	NE TAXI RANK AND RI	ETURN.
12.3	ľ	RIGHT IN ⁻ LEFT INT(TO HARDWICK STREE	T, TURN LEFT INTO RIGHT INTO VOORT	HARDI	NG STREET, RIGHT II	ESSELS STREET, TURN NTO ALLEN STREET, TO TERMINUS STREET
12.4	ł	FROM OS	IZWENI TOWNSHIP AL	L UNITS TO MADAD	ENI TO	WNSHIP ALL SECTIC	NS AND RETURN.
12.5		FROM OS RETURN.	IZWENI TAXI RANK, RI	GHT INTO MR483, L	EFT R	34, RIGHT TO UTRECI	HT TAXI RANK AND
12.6			WCASTLE TAXI RANK, EE TAXI RANK AND RE		GHT AI	LEN STREET RIGHT	N11 LEFT R621 LEFT R68
12.7			WCASTLE TAXI RANK, TO CHURCH STREET T				
12.8			WCASTLE TAXI RANK, E STREET LEFT INTO				T N11, LEFT N3, LEFT RBAN TAXI RANK AND
12.9			WCASTLE TAXI RANK, LEFT TO R33 VRYHEII				EFT MR483 RIGHT R34
12.1			WCASTLE TAXI RANK, T DUMBE TAXI RANK I				MR483 RIGHT R34 LEFT
12.1 ⁻			WCASTLE TAXI RANK NKANDE ROAD TO N				11 RIGHT MR483 RIGHT
12.1	-	TURN LEF	WCASTLE TAXI RANK T INTO N11, TURN RIC ENI AND RETURN.				GHT INTO ALLEN STREET, THE TAXI RANK IN
12.1			WCASTLE TAXI RANK, 4 LEFT R33 ONTO R69				

		transport Department: Transport Province of KwaZulu-Natal		GAZETTE LGKZNG64-2017- MAR REGION: ALL	
1) A	pplication N	Number: APP0086473	2)	Gazette Number: LGKZNG64-2017-MAR	
´ II	pplicant: TAD NO. 49122 SSOCIATION:		4)	Applicant Address: P.O. BOX 1049 EMPANGENI	
				3880	
		ence Holder: NOT APPLICABLE APPLICABLE	6)	Existing Licence Holder Address: NOT APPLICABLE	
7) Т	ype of appli	ication: NEW OPERATING LICENCE	8)	Operating Licence Number: NOTAVAILABLE	
9) V	ehicle Type	: MINIBUS	10)	1 X 13 (SEATED) + 0 (STANDING)	
11) F	legion: UTH				
12.1		PROVED A-RANK INTO R34 INTO PIET RET H RANK PICK AND DROP AND RETURN WIT		ITO REKENHOLDM INTO VICTORIA STREET TO SSENGERS	
12.2		PROVED A-RANK INTO R34, INTO JOHN RC K, RETURN WITH PASSENGERS.	DSS H	IGHWAY TO RICHARDSBAY C.B.D. APPROVED	
12.3		PROVED A-RANK INTO R34, INTO R66 INT D RETURN WITH PASSENGERS.	o os	BORN ROAD TO ESHOWE RANK PICK AND	
12.4	-	PROVED A-RANK R34 INTO EAST STREET P AND RETURN WITH PASSENGERS.	INTO	CHURCH STREET INTO VRYHEID PLAZA PICK	
12.5	-	RANK TAXI RANK TO POINT WITHIN THE PF DOWN OF PASSENGERS EN ROUTE.	ROVIN	ICE OF KZN ONLY. NO PICKING UP OR	
12.6	-	PROVED A-RANK INTO R34 INTO NII KERK TLE TAXI RANK AND RETURN WITH PASSE			
12.7		PROVED A-RANK INTO R34 INTO N11 INTO HANNESBURG DIRECT AND RETURN WITH		WANDERERS STREET, PARK CITY TAXI RANK SENGERS.	
12.8		PROVED A-RANK R34, N2, M27, M4, R102, I WITH PASSENGERS.	M17 T	O DURBAN STATION AND PASS BEREA AND	
12.9		PROVED A-RANK R34, R68 FORTH LIOUS E ENI WITH PASSENGERS.	BABAN	IANGU INTO NQUTHU TAXI RANK TO	
12.10	FROM AP PASSENC	PROVED A-RANK R34, PIET RETIEF, R226, GERS.	P503,	TO NKANDLA AND RETURN WITH	
12.11		PROVED A-RANK R34, BRYN STREET INTC NGINDLOVU AND PROCEED TO MANDENI		AZAAR HANDSON ROAD, TANNER ROAD, N2 ANK AND RETURN WITH PASSENGERS.	
12.12					
12.13	ROAD N2	PROVE A-RANK R34 BIYELA STREET, BRY PASS NSELENI INTO R102 PASS MTUBAT E AND RETURN WITH PASSENGERS.	-	EET, OK BAZAAR, UNION STREET, Z.S. M ALONG P237 PASS HLUHLUWE AND PROCEED	

	transport Department: Transport Province of KwaZulu-Natal		GAZETTE LGKZNG64-2017- MAR REGION: ALL	
1)	Application Number: APP0086499	2)	Gazette Number: LGKZNG64-2017-MAR	
3)	Applicant: KL HLONGWANE ID NO. 6909055842088 Association: BERGVILLE TAXI ASSOCIATION	4)	Applicant Address: P.O BOX 275 BERGVILLE	
			3150	
5)	Existing Licence Holder: NOT APPLICABLE ID NO. NOT APPLICABLE	6)	Existing Licence Holder Address: NOT APPLICABLE	
7)	Type of application: NEW OPERATING LICENCE	8)	Operating Licence Number: NOTAVAILABLE	
9)	Vehicle Type: MINIBUS	10)	1 X 13 (SEATED) + 0 (STANDING)	
11)	Region: UTHUKELA			
12.1	.1 FROM STULWANE TAXI RANK STRAIGHT WITH D1355, TURN RIGHT TO P394, TURN LEFT TO P10-2, TURN TO P11-1, TURN RIGHT TO WEST STREET, TURN LEFT TO BERGVILLE TAXI RANK AND RETURN ON THE SAME ROUTE.			

			transport Department: Transport Province of KwaZulu-Natal			GAZETTE LGKZNG64-2017- MAR REGION: ALL
1)	Ар	plication N	lumber: APP0086350	2)	Gazette Number: LG	KZNG64-2017-MAR
3)	Applicant: SM NDLOVU ID NO. 8008286137083 Association: PIESANG RIVER TRANSPORT SERVICES		4)	Applicant Address: C27 INANDA NEWTOWN 4310		
5)	Existing Licence Holder: SR DLAMINI ID NO. 5709225789081		6)	Existing Licence Holder Address: P O BOX 161 WINKLESPRUIT KWAZULU NATAL KWA-ZULU NATAL 4145		
7)	Ту	pe of appli	cation: NORMAL TRANSFER	8)	Operating Licence N	umber: LKNKZN0118051
9)	Ve	hicle Type	: NOT AVAILABLE	10)	1 X 15 (SEATED) + 0	(STANDING)
11)	Re	gion: GRE	ATER NORTH			
12.1	1	From Ranl	IG TO KWAMASHU STATION < on Road 108466 (new road) left into Ithendel oad, right Malandela Road to Rank and return			nto Sibisi Road, right
12.2	 6. PIESANG TO DURBAN From Rank Road 108466 (new road) left Dalmeny Road, left Ntuzuma Access Road becoming Road 102 Umngeni Road, Soldiers Way to Soldiers Way Taxi Rank, right into Field Street, left into Leopold Street to Centenary Road Rank. From Rank Road 108466 (new road), left Dalmeny Road, left Ntuzuma Access Road right becoming R102, M25, right along N2 to N2 off ramp with Inanda Road, left M21 Inanda Road through Springfield Park, right North Coast Road, becoming Umngeni Road, right Leopold Street Warwick Avenue to Centenary Road Taxi Rank. (NO PICKING UP OF PASSENGERS ALONG UMNGENI ROAD) From Rank Road 108466 (new road), left Dalmeny Road left Ntuzuma Access Road becoming Road 102 M25, right N2 along N2 to its off rampwith M21 and Umngeni left M19, into Umngeni M19 Connaught Bridge, Umngeni Road Soldiers Way Taxi Rank, right into Field Street, left into Leopold Street, Warwick Avenue to Centenary Road Taxi Rank. 					
			NG UP OF PASSENGERS ALONG UMNGEN		· /.	

			transport Department: Transport Province of KwaZulu-Natal		GAZETTE LGKZNG64-2017- MAR REGION: ALL	
1)	Ар	plication N	Number: APP0086424	2)	Gazette Number: LGKZNG64-2017-MAR	
3)			4)	Applicant Address: 26 GILBERT RD PMBURG 3200		
5)	5) Existing Licence Holder: MA MASOKA ID NO. 6109135372087		6)	Existing Licence Holder Address: 16 BARKER ROAD PRESTBURY PIETERMARITZBURG KWA-ZULU NATAL 3201		
7)	Ту	pe of appli	cation: NORMAL TRANSFER	8)	Operating Licence Number: LKNKZN0149325	
9)	Ve	hicle Type	: NOT AVAILABLE	10)	1 X 13 (SEATED) + 0 (STANDING)	
11)	Re	gion: UMC	GUNGUNDLOVU			
	 1) Region: UMGUNGUNDLOVU 2.1 ROUTE 1 KHUZWAYO INBOUND: From(origin): Willowfontein Taxi Terminus- Willowfontein/Z356(KPE0061) To(destination): Slatter Street Taxi Terminal (KPC0023) Route: Willowfontein,Z248,Z290 return Z290,Z248,Willowfontein F.J.Sithole,Sutherland, Moses Mabhida(Edendale)Langalibalele(Longmarket) Retief,Pietermaritz,Slatter OUTBOUND: From(origin): Slatter Street Taxi Terminal(KPC0023) To(destination): Willowfontein Taxi Terminus-Willowfontein/Z356(KPE0061) Route: Pietermaritz,Pine,Moses Mabhida(Edendale) Sutherland, F.J.Sithole,Willowfontein ALTERNATIVE ROUTING: OUTBOUND A: Pietermaritz,West Street Bus/Taxi Station,West,Jabu Ndlovu(Loop)Moses Mabhida (Edendale),Sunderland, F.J.Sithole,Willowfontein B: Pietermaritz,West Street Bus/Taxi Station,West,Jabu Ndlovu(Loop)Moses Mabhida (Edendale),Sunderland, F.J.Sithole,Willowfontein C: Pietermaritz,West Street Bus/Taxi Station,West,Jabu Prince Alfred,Campdrift,Moses Mabhida (Edendale),Sutherland, F.J.Sithole,Willowfontein C: Pietermaritz,West Street Bus/Taxi Station,West,Prince Alfred,Campdrift,Moses Mabhida (Edendale),Sutherland, F.J.Sithole,Willowfontein RESTRICTIONS: Along Willowfontein Road and F.J.Sithole Road(fromN10 to Sutherland Road),only off-loading of passengers is permitted. The loading of passengers along this section of the route is not permitted SPECIAL CONDITIONS: 					

		transport Department: Transport Province of KwaZulu-Natal		GAZETTE LGKZNG64-2017- MAR REGION: ALL
12.2	To(destina Route: Wil N48,V Moses OUTBOUN From(origi (h To(destina Route: Pie Suthe ALTERNA OUTBOUN A: Pieterma (Edendale B:Pieterma Willowfont C: Pieterm Sutherland RESTRIC Along Willow	n):Willowfontein Taxi Terminu tion):Slatter Street Taxi Termi (KPC0023) lowfontein,N48,Unnamed Roa Villowfontein,F.J.Sithole.Suthe s Mabhida(Edendale),Langalib ND: n): Slatter Street Taxi Termina (PC0023) tion):Wllowfontein Taxi Termin teritz,Pine,Moses Mabhida(Ec rlans,F.J.Sithole,Willwofontein TIVE ROUTING: ND aritz,West Street Bus/Taxi Stat ein aritz,West Street Bus/Taxi Stat ein aritz,West Street Bus/Taxi Stat ein Ions: Sutherland,F.J.Sithole,Willowfontein TIONS: Swfontein Road and F.J.Sithole	d,Unnamed Road rland alele,Retief,Pietermaritz Slatter I nus-Willowfontein/Z356(KPE0061) lendale, ttion,West,Jabu Ndlovu(Loop)Moses vfontein on,West Burger,Moses Mabhida(Ed	dendale Sutherland,F.J.Sithole Moses Mabhida(Edendale) ad),only off-loading of passengers is
	NONE	CONDITIONS: 6 AGAINST WILLOWFONTEI	N TAXI ASSOCIATION	
12.3	ROUTE 3 PHUPHA INBOUND From (orig To: (destin Route: Wil (Edendale OUTBOUN From(origi To(destina Route: Pie ALTERNA OUTBOUN A: Piterma (Edendale B: Pieterm (Edendale C: Pieterm	in): Willowfontein Taxi Termin hation):Slatter Street Taxi Term lowfontein,Z211 return Z211,V),Langalibalele(Longmakert),F ND: n): Slatter Street Taxi Termina tion): Willowfontein Taxi Rank termaritz,Pine,Moses Mabhida TIVE ROUTING: ND ritz,West Street Bus/Taxi Stat),Sutherland,F.J.Sithole,Willow aritz,West Street Bus/Taxi Stat),Sutherland,F.J.Sithole,Willow aritz,West Street Bus/Taxi Stat),Sutherland,F.J.Sithole,Willow	Villowfontein,F.J.Sithole,Sutherland, tetief,Pietermaritz,Slatter I (KPC0023) Terminus-Willowfontein/Z356(KPE(a(Edendale),Sutherland,F.J.Sithole,N ion,West,Jabu Ndlovu(Loop),Moses vfontein tion,West,Burger,Moses Mabhida	0061) Willowfontein Mabhida
	Along willo passenger SPECIAL NONE	wfontein Road and F.J.Sithole	bassengers along this section of the	Sutherland Road),only off-loading of route is not permitted.

		transport Department: Transport Province of KwaZulu-Natal		GAZETTE LGKZNG64-2017- MAR REGION: ALL
12.4	To(dstinat Route: Z356,Z37 (Longmarl OUTBOUI From(origi To:(destin Route: Pie ALTERNA OUTBOUI A: Pieterm (Edendale B:Pieterar (Edendale C: Pieterm	n): Willowfontein Taxi Terminus-V on):Slatter Street Taxi Terminal(K ,Z381,V359,Z356,Willowfontein,F et),Retief,Pietermaritz,Slatter ND: n): Slatter Street taxi Terminal(KF ation):Willowfontein Taxi Terminus termaritz,Pine,Mosese Mabhida(E TIVE ROUTING: ND aritz,West,StreetBus/TaxiStation,),Sutherland,F.J.Sithole Willowfor nritz,West Street Bus/TaxiStation,),Sutherland,F.J.Sithole,Willowfor	PC0023) 5.J.Sithole,Sutherland,Moses Mabh C0023) 5-Willowfontein/Z356(KPE0061) Edendale),Sunderland,F.J.Sithole,V West,Jabu Ndlovu(Loop)Moses Ma tein West Burger,Moses Mabhida	Villowfontein abhida
	permitted. SPECIAL NONE	owfontein Road and F.J.Sithole R	oad(fromN10 to Suntherland Road) his section of the route is not perm AXI ASSOCIATION	
12.5	ROUTE 5 WILLOWF INBOUND From(origi To(destina (Edendale OUTBOUI From(origi Route: Pie ALTERNA OUTBOUI A. Pieterm (Edendale B:Pieterm (Edendale C: Pieterm Sutherland RESTRIC Along Will permitted. SPECIAL NONE	n): Willowfontein Taxi Terminus V tion): Willowfontein,N48,Z255,Z24),Langalibalele(Longmarket,Retie ND n): Slatter Street Taxi terminal(KF termaritz,Pine,Moses Mabhida(Ed TIVE ROUTING: ND aritz,West Street Bus/Taxi Station)Sunderland,F.J.Sithole,Willowfor aritz,West Street Bus/Taxi Station 0,Sutherland,F,J,Sithole,Willowfor aritz,west Street Bus/Taxi Station aritz,west Street Bus/Taxi Station 1,F.J.Sithole,Willowfontein FIONS: pwfontein Road and F.J.Sithole R	48,Willowfontein,F.J.Sithole,Sunde Pietermaritz,Slatter C0023) dendale)Sutherland,F.J.Sithole,Will n,West,Jabu Ndlovu,West,Jabu Ndl tein,Z248,Z272,Z255,N48,Willowfo West Burger,Moses Mabhida htein,Z248,Z272,Z255,N48,Willowfo ,West,Prince Alfred,Campsdrift,Mo pad(fromN10 to Sutherland Road) his section of the route is not permi	lowfontein lovu(Loop),Moses Mabhida ontein ontein ses Mabhida(Edendale) only off-loading of passengers is

		transport Department: Transport Province of KwaZulu-Natal		GAZETTE LGKZNG64-2017- MAR REGION: ALL
1)	Applicati	on Number: APP0086497	2)	Gazette Number: LGKZNG64-2017-MAR
3)	ID NO. 60	t: DR MASIKANE 110235386086 ion: LINDELANI TAXI ASSOCIATION	4)	Applicant Address: 302 POLLIRICH NEWLANDS WEST 4031
5)		Licence Holder: DN NDEBELE 11106119086	6)	Existing Licence Holder Address: A833 CONGELLA RD KWAMASHU, DURBAN KWA ZULU NATAL KWA-ZULU NATAL 4360
7)	Type of a	pplication: NORMAL TRANSFER	8)	Operating Licence Number: LKNKZN0147988
9)	Vehicle T	ype: NOT AVAILABLE	10)	1 X 12 (SEATED) + 0 (STANDING)
11)	Region:	GREATER NORTH		
12.	4. LIN From into M		ed above with d proceed alc	iin Lindelani area, into Newlands Express Way, left ng Malandela Road to KwaMashu Main/Malandela e same Route in reverse.

		transport Department: Transport Province of KwaZulu-Natal	GAZETTE LGKZNG64-2017- MAR REGION: ALL	
12.2	-	ED ROUTES NI TAXI ASSOCIATION		
	Route 1 LINDELAN	NI TO DURBAN		
	1.1 FORV	VARD ROUTE		
From an informal Rank (KwaNdlanzi), Lindelani on New Road, along New Road, left into Vxamu Avenu (right into Dukuza Street, left into Street No.106604), right into Street No.106487, along Street No.1064 right into Street No.106585, into Street No.106583, right into Ingcebo Drive, left into Newlands Express into Khangela Street, along Khangela Street, right into Newlands Express Way, left into Castlehill Drive Hilldale Drive, right into Briardale Drive, right into Inanda Road (M21).				
	1.2 FORW	VARD ROUTE		
	turn right i until the Q Way, turn Khangela	nto an unnamed Road to the Quarry, along this ro Quarry and return along the same route to Newland right into Dukuza Road, turn right into Newlands E Street, right into Newlands Express Way, left into Drive, right into Inanda	Express Way, left into Khangela Street, along	
	1.3 FORW	VARD ROUTE		
	Street, into into Street Khangela	o Vxamu Avenue, right into Street No.106487. alo	r Newlands Express Way (dirt road), along Dukuza ng Street No.106487, turn right into Street No.106585, rlands Express Way, right into Khangela Street, along Castlehill Drive, left into Hilldale Drive, right into	
		. THE ROUTES BELOW ORIGINATE FROM THE DVE STARTING POINTS.		
		ATE ROUTE: VARD ROUTE		
	Coast Roa Soldiers V	ad, into Umgeni Road (R102), into Soldiers Way, r	Road (M21), into Sea Cow Lake Road, right into North ight into Pine Street into Field Street and proceed to Street, right into Warwick Avenue, left into Etna Lane	
	1.5 FORW	VARD ROUTE		
	New Umg left into an to Soldiers	eni Road (M19), along M19, right into Alpine Road n on-ramp to the N3, Eastbound, along the N3, into	Road (M21), right into an on-ramp to the N2, left into I (M10), into Brickfield Road, right into Randles Road, O Commercial Road, left into Field Street, and proceed eopold Street, right into Warwick Avenue, left into d Taxi Rank.	
	1.6 FORWARD ROUTE			
	the N2, lef Soldiers V	ft into the N3 off-ramp, along the N3, into Commer	Road (M21), right into the on-ramp to the N2, along cial Road, left into Field Street and proceed to t, right into Warwick Avenue, left into Etna Lane and	

		transport Department: Transport Province of KwaZulu-Natal		GAZETTE LGKZNG64-2017- MAR REGION: ALL
12.3	FORWAR INANDA F ROAD, RI BRICKHIL INTO ORI STREET,	GHT IÌNO ÑORTH COAST ROAD, L ROAD, INTO POINT ROAD, RIGI DINANCE ROAD, LEFT INTO SOLD AND PROCEED TO SOLDIERS WA	AY, BACK INTO INANDA ROAD (M21 INTO UMGENI ROAD, LEFT INTO AR IT INTO BAY TERRACE, RIGHT INTO IERS WAY, RIGHT INTO QUEEN STR AY TAXI RANK, OR, LEFT INTO LEOP E AND PROCEED TO WARWICK AVE	GYLE ROAD, RIGHT INTO STANGER STREET, LEFT REET, RIGHT INTO FIELD OLD STREET, RIGHT INTO
12.4	FORWAR 2.1 INANDA F RAMP TC ROAD (M ROAD, RI RIGHT IN 2.2 ALONG T ROAD, LE KYALAMI	D THE N2, RIGHT INTO UMGENI RO 32), INTO SHEPSTONE ROAD (M3 GHT INTO ST. JOHN'S AVENUE, F TO HILL STREET AND PROCEED HE ABOVE ROUTES, INTO OLD M EFT INTO ALBERT STREET, RIGHT	AY , BACK INTO INANDA ROAD (M2 DAD (M19), ALONG M19,, TURN RIGH 2), OR LEFT INTO CHELSEA AVENUE RIGHT INTO OLD MAIN ROAD, LEFT II TO THE END POINT DIRECT AND RE AIN ROAD, INTO RICHMOND ROAD, TINTO MALCOLM ROAD, RIGHT INTO OAD, LEFT INTO TRAFFORD ROAD, R ROAD DIRECT AND RETURN.	IT INTO BLAIR ATHOLL E. LEFT INTO ESCOM NTO CROMPTON ROAD, TURN. RIGHT INTO ALEXANDER O CIRCUIT ROAD, INTO
12.5	FORWAR ROUTE 4 ALONG T EXPRESS MALAND	- HE ROUTES DETAILED ABOVE W S WAY, LEFT INTO MPANGELE RC	ITHIN LINDELANI AREA (A, B OR C), AD, LEFT INTO MALANDELA ROAD MALANDELA ROAD TAXI RANK AT TH	AND PROCEED ALONG

		transport Department: Transport Province of KwaZulu-Nata	al	GAZETTE LGKZNG64-2017- MAR REGION: ALL
12.6	FORWAR FROM AN AVENUE, NO.10648 NO.10658 KHANGEI	OR, (RIGHT INTO DUKUZA 37, ALONG STREET NO.106 33, RIGHT INTO INGCEBO D LA STREET, ALONG KHANG IILL DRIVE, LEFT INTO HILL	DLANZI) ON NEW ROAD, ALONG NEW RO STREET, LEFT INTO STREET NO.106604 487, TURN RIGHT INTO STREET NO.1065 DRIVE, LEFT INTO NEWLANDS EXPRESS GELA STREET, RIGHT INTO NEWLANDS E DALE DRIVE, RIGHT INTO BRIARDALE D	AD, LEFT INTO VXAMU), RIGHT INTO STREET 85, INTO STREET WAY, RIGHT INTO EXPRESS WAY, LEFT INTO
	turn right i until the C Way, turn Khangela Briadale D 1.3 Forwa along Duk Street No Khangela Hilldale D	nto an unnamed Road to the uarry and return along the sa right into Dukuza Road, turn Street, right into Newlands E Drive, right into Inanda Road (rd Route From informal Taxi uza Street, into Vxamu Aven 106585, into Street No 10658 Street, along Khangela Street rive, right into Briadale Drive,	Rank on Dukuza Street Lindelani near Newl ue, right into Street No 106487, along Street 83, right into Ingcebo Drive, left into Newland et, right into Newlands Express Way, left into	Emolweni Cemetery, continue ght into Newlands Express hangela Street, along b Hilldale Drive, right into ands Express Way (dirt road), t No 106487, turn right into ds Express Way, right into Castlehill Drive, left into
	1.4. FORV		ay, back into Inanda Road (M21), into Sea C R102), into Soldiers Way TaxiRank, or Field	
	1.5 FORWAR Inanda Ro new Umge left into ar to Soldiers	D ROUTE bad (M21), into Inanda Highw eni Road (M19), along M19, r n on ramp to the N3, Eastbou	a Lane proceeding to Warwick Avenue/Canc ay, back into Inanda Road (M21), right into a ight into Alpine Road (M10), into Brickfield R nd, along the N3, into Commercial Rao, left i eld Street, left into Leopold Street, right into ' ngate Road Taxi Rank.	an on ramp to the N2, left into Road, right into Randles Road, into Field Street, and proceed
	Inanda Ro N2, left int or along F	to N3 off-ramp, along the N3,	γ, back into Inanda Road (M21), right into the into Commercial Road, left into Field Street Street, right into Warwick Avenue, left into Et i Rank.	and proceed to Soldiers Way,
12.7	FORWAR ALONG T MPANGE ROAD, RI RINALDO	LE ROAD, ALONG MPANGE GHT INTO THE ON-RAMP 1	I (A, B OR C) ABOVE, INTO NEWLANDE EX ELE ROAD, LEFT INTO MALANDELA ROAE FO KWAMASHU HIGHWAY (M25), ALONG NGA ROCKS DRIVE (M12), INTO LIGHTHO R WAY.), ALONG MALANDELA M25 INTO R102, LEFT INTO
	KWAMAS LEFT INT OFF-RAM RIGHT IN	O THE OFF-RAMP TO M41, IP, TURN LEFT INTO UMHL TO LIGHTHOUSE ROAD, LE	INTO THE ON-RAMP TO THE NATIONAL F RIGHT ITNO M41, ALONG M41, LEFT INTO ANGA ROCKS DRIVE, ALONG UMHLANGA EFT INTO TANAGER WAY AND PROCEED RN ALONG THE SAME ROUTE IN REVERS	O UMHĽANGA ROCKS DRIVE A ROCKS DRIVE, TURN D TO THE END POINT ON

	transport Department: Transport Province of KwaZulu-Natal	GAZETTE LGKZNG64-2017- MAR REGION: ALL
12.8	LINDELANI TO PHOENIX TAXI RANK FORWARD ROUTE 3 INTO DUKUZA STREET, INTO VXAMU DRIVE, RIGHT INTO IHOLBH DRIVE, LEFT INTO NTUZUMA ACCESS ROAD, INTO INDUSTRIAL F HIGHWAY, RIGHT INTO PARTHENON STREET, LEFT AND PROCEI AND RETURN ALONG THE SAME ROUTE IN REVERSE.	PARK ROAD, LEFT INTO PHOENIX
12.9	N.B. ALL THE ROUTES BELOW (ROUTES 1-7) ORIGINATE FROM T FORWARD ROUTE 1A INANDA ROAD (M21), INTO INANDA HIGHWAY, BACK INTO INAND ROAD, RIGHT INTO NORTH COAST ROAD, INTO UMGENI ROAD, I FIELD STREET AND PROCEED TO SOLDIERS WAY TAXI RANK, O LEOPOLD STREET, RIGHT INTO WARWICK AVENUE, LEFT INTO E AVENUE/CANONGATE ROAD TAXI RANK.	A ROAD (M21) INTO SEA COW LAKE NTO SOLDIERS WAY, RIGHT INTO R ALONG FIELD STREET, LEFT INTO
12.10	RETURN ROUTE (1.4) 7.1. DURBAN TO LINDELANI From Canongate Road /Warwick Avenue Taxi Rank, right into Etna Lar Street, left into Albert Street, into Umgeni Road, along Umgeni Road, ir Lake Road, into Inanda Road (M21), into Inanda Highway, left into New Drive, right into Castlehill Drive, left into Newlands Express Way and pr 1.1,1.2,or 1.3 above in reverse direction. 7.2 ALTERNATIVELY Inanda Road (M21), left into Briadale Drive, left into Hilldale Drive, right Express Way and proved to Lindelani using any of routes 1.1, 1.2 or 1.	nto North Coast Road, left into Šea Cow vlands West Drive, along Newlands West roceed to Lindelani using either Route t into Castlehill Drive, right into Newlands
12.11	RETURN ROUTE (1.6) 7.3 From Canongate Road/Warwick Avenue Taxi Rank, right into Etna Lan Street, right into Alice Street, right into Market Road, right into Leopold Western Freeway (N3), into the on- ramp to the N2, along the N2, left in Inanda Road (M21, into Inanda Highway, and proceed as per the return above.	Street, into Canongate Road, into the nto the off-ramp to Inanda Road, left into
12.12	RETURN ROUTE 1B FROM SOLDIERS WAY TAXI RANK, RIGHT INTO FIELD STREET, IN ROAD (R102), INTO NORTH COAST ROAD, LEFT INTO SEA COW L ALONG INANDA ROAD, INTO INANDA HIGHWAY AND CONTINUE A 1C ABOVE. ALTERNATIVELY FROM SOLDIERS WAY TAXI RANK, RIGHT INTO FIELD STREET, L LEOPOLD STREET, INTO CANONGATE ROAD, INTO THE N3, WES ON-RAMP TO THE N2, ALONG THE N2, LEFT INTO INANDA ROAD (M21), INTO INANDA HIGHWAY AND CONTINUEAS PER ANY OF TI	AKE ROAD, INTO INANDA ROAD (M21), AS PER THE RETURN ROUTES IN 1A OR EFT INTO LEOPOLD STREET, ALONG TBOUND, ALONG THE N3, INTO THE OFF-RAMP, LEFT INTO INANDA ROAD
12.13	ALTERNATIVELY 7.5 From Soldiers Way Taxi Rank, right into Field Street, left into Leopold S Cannongate Road, into the N3, Westbound, along the N3, into the on- Inanda Road off ramp, left into Inanda Road (m21), into Inanda Highwa routes.	ramp to the N2, along the N2, left into

		transport Department: Transport Province of KwaZulu-Natal		GAZETTE LGKZNG64-2017- MAR REGION: ALL
12.14	FORWAR	D ROUTE		
	1.7 LINDE	LANI TO POINT		
	Coast Roa right into E Street, righ	d, into Umgeni Road(R102), left in ay Terrace, right into Stanger Stro it into Field Street, and proceed to	ack into Inanda Road (M21), into Sea (nto Argyle Road, right into Brickhill Roa eet, left into Ordnance Road, left into S Soldiers Way Taxi Rank, OR left into nceed to Warwick Avenue/Canongate R	ad, into Point, into Point Road, Soldiers Way, right into Queen Leopold Street, right into
12.15	FORWAR	D ROUTE		
	3. LINDEL	ANI TO PHOENIX TAXI RANK		
	into Ithend	ele Drive, left into Ntuzuma Acces	along Dukuza Street into Vxamu Driv s Road, into Industrial Park Road, left loenix Taxi Rank direct and return alor	into Phoenix Highway, right
12.16	FORWAR	D ROUTE		
	5.1. From Mpangele KwaMashi Umhlanga	Road, along Mpangele Road, left J Highway (M25), along M25 into l	ites described in above, into Newland into Malandela Road, along Malandela R102, left into Rinaldo Road, left into L se Road, left into Tanager Way and pro g the same route in reverse.	a Road, right into the on-ramp to Jmhlanga Rocks Drive, along
	ALTERNA	TE 2		
	ramp to M Drive, alor	41, right into M41, along M41, left g Umhlanga Rocks Drive, turn rig	on-ramp to the National Route (N2), a into Umhlanga Rocks Drive off-ramp, t ht into Lighthouse Road, left into Tana and return along the same route in rev	turn left into Umhlanga Rocks ger Way and proceed to the
12.17	FORWAR	D ROUTE		
	From Lind (M21), into into Prosp Old South	Inanda Highway, into Inanda Roa ecton/Isipingo off-ramp, turn right	within Lindelani as per 3,4 and 5 descr ad, turn right into the N2 on-ramp, into nto Prospecton Road (R102), along P oproved Taxi Rank in Isipingo Central	the N2, along the N2, turn left rospecton Road, turn left into
12.18	7.4. From Coast Roa		Field Street, into Albert Street, into Ur to Inanda Road (21), along Inanda Ro 3 above.	

		transport		GAZETTE
2		Department:		LGKZNG64-2017-
4		Transport Province of KwaZulu-Natal		MAR
				REGION: ALL
1)		Number: APP0085923	2)	Gazette Number: LGKZNG64-2017-MAR
3)	Applicant: Z ID NO. 72060 Association: (HARDING)		4)	Applicant Address: P.O BOX 620 HARDING 4680
5)	Existing Lice ID NO. 57082	ence Holder: NF SHANGASE 240418080	6)	Existing Licence Holder Address: P.O BOX 620 HARDING 4680
7)	Type of appl	ication: NORMAL TRANSFER	8)	Operating Licence Number: LGKZN1003000574
9)	Vehicle Type	: MINIBUS	10)	1 X 12 (SEATED) + 0 (STANDING)
11)	Region: UGL	J-OGWINI		
12.1	HARDING	G TAXI RANK TO DURBAN.	·	
	INTERSE HAWKINS ALONG N LEFT INT HUIS), TL (OFFLOA AVENUE, DUTCH R FORWAR	2 AND TURN TO THE RIGHT (EAST) PROC O PROSPECTON ROAD, TURN RIGHT TO V JRN RIGHT TO MOBENI ROAD JOIN HIMAL D & LOAD), (SWINTON ROAD), PROCEED OLD DUTCH ROAD, CENTENARY UNTIL Y OAD, CENTENARY UNTIL YOU REACH RA D ROUTE IN REVERSE.	TREET NTO HA XEED A WILCO AYAS I AYAS I TO N2 YOU JO	
12.2	HARDING	G TAXI RANK TO IZINGOLWENI.		
	INTERSE / HAWKIN ALONG N	CTION YOU TURN LEFT INTO LIVINGSTON IS STREET INTERSECTION; TURN RIGHT I I2AND TURN TO THE RIGHT (EAST) PROC ED TAXI RANK IN IZINGOLWENI. OFFLOAD	NE STR INTO H EED UI	NTO FIELD STREET UPON REACHING THE EET UNTIL YOU APPROACH THE LIVINGSTONE AWKINS STREET LEADING TO N2. PROCEED NTIL YOU TURN TO THE RIGHT INTO O AND RETURN ALONG THE FORWARD ROUTE
12.3	HARDING	TAXI RANK TO PIETERMARITZBURG.		
	TURN LEI INTERSE (WEST) P IXOPO, R LEFT INT PIETERM	FT INTO LIVINGSTONE STREET UNTIL API CTION, AND TURN RIGHT INTO HAWKINS ROCEED UNTIL TURNING RIGHT TO R56. ICHMOND, AND AT PIETERMARITZBURG I O COMMERCIAL ROAD UNTIL JOINING LO ARITZBURG. OFFLOAD, LOAD AND RETUI	PROAC STREE PROCI EITHEF NGMA RN ALC	R TURN LEFT INTO COLLEGE ROAD OR TURN RKET STREET INTO APPROVED TAXI RANK IN DNG THE FORWARD ROUTE IN REVERSE.
		OP OFF AT MZIMKHULU, IXOPO AND RICH	HMONE)
12.4	FROM AP INTERSE HAWKINS ALONG N	S STREET INTERSECTION TURN RIGHT IN	TREET TO HA' PROCE	UNTIL YOU APPROACH THE LIVINGSTONE / WKINS STREET LEADING TO N2. PROCEED EED INTO APPROVED TAXI RANK IN KOKSTAD
12.5	FROM AF YOU JOIN	N GUNDRIFT/BIZANA, AND TURN LEFT INT N CAPE. OFFLOAD, LOAD AND RETURN AL	O R56	G HAWKINS STREET INTO N2, PROCEED UNTIL TO APPROVED TAXI RANK IN BIZANA IN THE THE FORWARD ROUTE FORWARD ROUTE IN



transport Department:



LGKZNG64-2017-MAR

Transport **Province of KwaZulu-Natal**

REGION: ALL

12.6 FROM APPROVED TAXI RANK IN HARDING PROCEED ALONG HAWKINS STREET INTO N2, PROCEED AND PASS KOKSTAD AND TURN LEFT TOWARDS UMTATA AND TURN LEFT INTO R61 (PHAKADE) PROCEDD AND TURN RIGHT AT MAGUSHENI AND PROCEED TO FLAGSTAFF (DROP OFF), PROCEED ALONG R61 TO LUSIKISIKI TAXI RANK. OFFLOAD, LOAD AND RETURN ALONG THE FORWARD ROUTE IN REVERSE. ALTERNATIVELY TURN AT MAGUSHENI (R61) TOWARDS BIZANA, TURN LEFT AND JOIN HARDING ROAD AT THE NOMLACU TURN OFF AND PROCEED TO HARDING 12.7 UPON LEAVING HARDING TAXI RANK, TURN LEFT TO FIELD STREET UPON REACHING THE INTERSECTION, TURN LEFT INTO LIVINGSTONE STREET UNTIL APPROACHING THE LIVINGSTONE / HAWKINS STREET INTERSECTION, AND TURN RIGHT INTO HAWKINS STREET LEADING TO N2. PROCEED ALONG N2, TURN TO THE RIGHT (EAST) AND PROCEED TO APPROVED TAXI RANK IN PORT SHEPSTONE. OFFLOAD, LOAD AND RETURN ALONG THE FORWARD ROUTE IN REVERSE. 12.8 FROM APPROVED TAXI RANK IN HARDING PROCEED ALONG HAWKINS STREET INTO N2. PROCEED TOWARDS KOKSTAD THEN TURN LEFT INTO N2 TOWARDS UMTATA, TURN LEFT INTO R61 (PHAKADE) PROCEED INTO APPROVED TAXI RANK IN FLAGSTAFF. OFFLOAD, LOAD AND RETURN ALONG THE FORWARD ROUTE IN REVERSE. ALTERNATIVELY: TURN AT MAGUSHENI (R61) TOWARDS BIZANA, TURN LEFT AND JOIN HARDING ROAD AT THE NOMLACU TURN OFF PROCEED TO HARDING.

		transport Department: Transport Province of KwaZulu-Natal			GAZETTE LGKZNG64-2017- MAR REGION: ALL
1)	Application	Number: APP0086302	2)	Gazette Number: LG	KZNG64-2017-MAR
	ID NO. 7304	O THABEDE 015576084 : KLIPRIVER TAXI ASSOCIATION	4)	Applicant Address: P O BOX 5051 EZAKHENI KWAZULU-NATAL 3381	
	Existing Lic ID NO. 4902	ence Holder: TE NZIMANDE 200596081	6)	Existing Licence Ho P.O. BOX 50 EZAKHENI LADYSMITH KWA-ZULU NATAL 3381	lder Address:
7)	Type of app	lication: NORMAL TRANSFER	8)	Operating Licence N LGKZN0303000133	umber:
9)	Vehicle Type	e: MINIBUS	10)	1 X 15 (SEATED) + 0	(STANDING)
11)	Region: UTH	IUKELA			
12.1	A INBOU LOAD AN DANSKR ROAD,TL ROAD TL STREET, LEFT INT	THENI TO LADYSMITH/LYELL STREET TAXI ND: FROM EZAKHENI TAXI RANK AT SHAK ID OFFLOAD,ALONG P325 TURN LEFT INT AAL LOAD AND OFFLOAD,ALONG HELPME JRN LEFT INTO THOMPSON ROAD INTO IL JRN RIGHT INTO ALFRED STREET TURN L TURNRIGHT INTO LYELL STREET TAXI RA TO MURCHISON STREET OFFLOAD ALONG TO LYELL STREET AND TURN RIGHT INTO	(A STRE O HELF EKAAR LING R EFT IN NK.OR MURC	EET, ALONG SHAKA S MEKAAR ROAD LOAE ROAD TURN LEFT IN OAD LOAD AND OFFL TO CRAWSHAW ROAI PROCEED ALONG AL HISON TURN LEFT IN	O AND OFFLOAD INTO TO NEWCASTLE OAD ALONG ILLING D INTO LYEEL FRED STREET,TURN
	LYELL S NEWCAS HELPME	OUND: FROM LYELL STREET TAXI RANK TREET ALONG LYEEL STREET INTO CRAS STLE ROAD ALONG NEWCASTLE ROAD TU KAAR ROAD TURN RIGHT INTO P323 ROA IN EZAKHENI TAXI RANK	HSHAV	V ROAD ALONG CRAV GHT INTO HELPMEKA	VSHAW ROAD INTO AR ROAD ALONG
		TWO IND : FROM EZAKHENI D SECTION BUS TE FT INTO P333 TURN LEFT INTO EZAKHEN			
	B. OUTB	OUND:USE THE SAME ROUTE AS PER FOI	RWARD	ROUTE.	

		transport Department: Transport Province of KwaZulu-Natal			GAZETTE LGKZNG64-2017- MAR
1)	Application	Number: APP0086351	2)	Gazette Number: LG	REGION: ALL
3)	Applicant: BI	L KHOZA	2) 4)	Applicant Address: P O BOX 481894 QUALBERT DURBAN 4078	KZING04-2017-WAR
5)	Existing Lice ID NO. 85121	ence Holder: N DLAMINI 15843084	6)	Existing Licence Hol P O BOX 3546 DURBAN DURBAN KWA-ZULU NATAL 4000	der Address:
7)	Type of appl	ication: NORMAL TRANSFER	8)	Operating Licence N LGKZN1303000833	umber:
9)	Vehicle Type		10)	1 X 15 (SEATED) + 0	(STANDING)
11) 12.1		BAN CENTRAL ANK NO.70 (DUNBAR ROAD) CATO MANOR			
	BELLAIR ROAD, LE LEFT INT ROAD, RI PROCEEL CANONG CATO MA OFF-RAM LEFT INT ROAD AN VICTORIA STREET, OFF-RAM LEFT INT ROAD AN	NK NO.70 ON DUNBAR ROAD, ALONG DUN ROAD, RIGHT INTO JAN SMUTS HIGHWAY, FT INTO AN ON-RAMP TO THE WESTERN O AN OFF-RAMP TO BEREA ROAD NORTH, GHT INTO MARKET ROAD, RIGHT INTO LEP O TO THE END POINT AT CANONGATE SOL ATE ROAD SOUTH TAXI RANK (DURBAN) T NOR. INTO CANONGATE ROAD, INTO WES P TO BRICKFIELD ROAD, LEFT INTO BRICH O BELLAIR ROAD, RIGHT INTO WIGGINS R D PROCEED TO RANK NO:70 ON DUNBAR P TO STARTING POINT: RANK NO:70 (DUN A STREET, RIGHT INTO QUEEN STREET, RI INTO CANONGATE ROAD, INTO THE WEST P TO BRICKFIELD ROAD, LEFT INTO BRICH O BELLAIR ROAD, RIGHT INTO WIGGINS R D PROCEED TO RANK NO:70 ON DUNBAR	LEFT FREE\ ALON OPOLI JTH T/ O STA TERN (FIELI OAD, I ROAE BAR F GHT I 'ERN I (FIELI OAD, I ROAE	INTO BRICKFIELD RC WAY, (N3), EASTBOUN IG BEREA ROAD NOR D STREET, INTO CAN AXI RANK. RETURN JO ARTING POINT: RANK I FREEWAY (N3), WES D ROAD, RIGHT INTO NETURN JOURNEY ROAD) CATO MANOR F NTO RUSSEL STREET FREEWAY (N3) WEST D ROAD, RIGHT INTO LEFT INTO DUNBAR R).	DAD, LEFT INTO RANDLES ID, (N3), ALONG THE N3, TH, INTO OLD DUTCH DNGATE ROAD AND DURNEY - FROM NO:70 (DURBAR ROAD) TBOUND, LEFT INTO AN JAN SMUTS HIGHWAY, COAD, ALONG DUNBAR FROM VICTORIA STREET FROM VICTORIA STREET FROM VICTORIA STREET FROM VICTORIA STREET FROM PICK UP POINT ON T, LEFT INTO LEOPOLD BOUND, LEFT INTO AN JAN SMUTS HIGHWAY, COAD, ALONG DUNBAR
12.2	TAXI STO FROM RA BELLAIR ROAD, LE INTO AN (ROAD SO STREET F SOLDIER ALTERNA FROM RA FRANCOI GALE STF LEFT INTO WEST ST TO THE E	NK NO.70 ON DURBAR ROAD, ALONG DUN ROAD, RIGHT INTO JAN SMUTS HIGHWAY, FT INTO AN ONRAMP TO THE WESTERN F OFF-RAMP T BEREA ROAD NORTH, RIGHT IUTH, INTO BEREA ROAD, INTO WEST STR RIGHT INTO VICTORIA STREET TO THE EN S 'WAY BUS RANK. TIVE - ROUTE NK NO.70 ON DUNBAR ROAD ALONG DUN S ROAD, LEFT INTO UMBILO ROAD [RIGHT REET, RIGHT INTO MOORE ROAD, LEFT IN O CANONGATE ROAD AND PROCEED TO O REET}] - LEFT INTO FIELD STREET, LEFT II	IBAR I LEFT REEV INTO EET L D OF I BAR F INTO TO WA CANON	ROAD, RIGHT INTO W INTO BRICKFIELD RC VAY (N3), EASTBOUNE BOTANIC GARDENS F EFT INTO FIELD STRE POINT ON VICTORIA S ROAD, LEFT INTO BOC BEREA ROAD INTO W ARWICK AVENUE {ALC NGATE SOUTH TAXI R QUEEN STREET, RIGH LDIERS WAY BUS RAM	IGGINS ROAD, LEFT INTO DAD, LEFT INTO RANDLES D, ALONG THE N3, LEFT ROAD, LEFT INTO BEREA ET LEFT INTO QUEENS STREET OPPOSITE OTH ROAD INTO VEST STREET OR INTO DNG WARWICK AVENUE, ANK} OR {RIGHT INTO T INTO VICTORIA STREET NK.
	RESTRIC	TED FROM PICKING UP ALONG BEREA RO	AD SC	JUTH AND WEST STR	EEI

		transport Department: Transport Province of KwaZulu-Natal	GAZETTE LGKZNG64-2017- MAR REGION: ALL
12.3	ENSIMBI	NI (PUTNEY PLACE) TO DURBAN (VICTORIA STREET TAXI STOP).	
	PLACE/ST DUNBAR HIGHWAY WESTERI NORTH, F INTO WES	E STARTING POINT AT THE INTERSECTION OF NUBIAN AVENUE AND FAFFORD CRESCENT, ALONG NUBIAN AVENUE, LEFT INTO BOROUG ROAD, RIGHT INTO WIGGINS ROAD, LEFT INTO BELLAIR ROAD, RIGH (LEFT INTO BRICKFIELD ROAD, LEFT INTO RANDLES ROAD, LEFT IN N FREEWAY (N3)EASTBOUND, ALONG THE N3, LEFT INTO AN OFF-RA RIGHT INTO BOTANIC GARDENS ROAD, LEFT INTO BEREA ROAD SOL ST STREET, LEFT INTO FIELD STREET, LEFT INTO QUEENS STREET, FO THE END POINT OF VICTORIA STREET OPPOSITE SOLDIER'S WAY	H ROAD, LEFT INTO IT INTO JAN SMUTS TO AN ON-RAMP TO THE MP TO BEREA ROAD JTH, INTO BEREA ROAD RIGHT INTO VICTORIA
	ALTERNA	ATIVE	
	PLACE/ST DUNBAR INTO BER WARWICH CANONG, QUEEN S SOLDIER (CANONG AVENUE A ROAD, LE WESTERI NORTH, II	HE STARTING POINT AT THE INTERSECTION OF NUBIAN AVENUE AN FAFFORD CRESCENT, ALONG NUBIAN AVENUE, RIGHT INTO BOROU ROAD, LEFT INTO BOOTH ROAD, INTO FRANCOIS ROAD, LEFT INTO EA ROAD INTO WEST STREET OR INTO GALE STREET, RIGHT INTO & AVENUE {ALONG WARWICK AVENUE, LEFT INTO CANONGATE ROA ATE SOUTH TAXI RANK} OR RIGHT INTO WEST STREET} LEFT INTO F TREET, RIGHT INTO VICTORIA STREET TO THE END POINT ON VICTO S WAY BUS RANK. INWARD JOURNEY - FROM ENSIMBINI (PUTNEY F GATE SOUTH TAXI RANK)FROM THE STARTING POINT AT THE INTERS AND PUTNEY PLACE/STAFFORD CRESCENT, ALONG NUBIAN AVENU FT INTO DUNBAR ROAD, RIGHT INTO WIGGINS ROAD, LEFT INTO AN OF REEWAY(N3), EASTBOUND, ALONG THE N3, LEFT INTO AN OFF-R. NTO OLD DUTCH ROAD, RIGHT INTO MARKET ROAD, RIGHT INTO LE ATE ROAD AND PROCEED TO THE END POINT AT CANONGATE ROA	GH ROAD, RIGHT INTO UMBILO ROAD (RIGHT MOORE ROAD, LEFT INTO D AND PROCEED TO FIELD STREET, LEFT INTO DRIA STREET OPPOSITE PLACE) TO DURBAN SECTION OF NUBIAN JE, LEFT INTO BOROUGH I ON-RAMP TO THE AMP TO BEREA ROAD OPOLD STREET, INTO
	RESTRIC	TED FROM PICKING UP ALONG BEREA ROAD SOUTH AND WEST STF	REET.
	RETURN		
	ROAD, IN ROAD, LE RIGHT IN NUBIAN A PUTNEY I	NONGATE SOUTH TAXI RANK (DURBAN) TO: ENSIMBINI (PUTNEY PL TO THE WESTERN FREEWAY, (N3), WESTBOUND LEFT INTO AN OFF FT INTO BRICKFIELD ROAD, RIGHT INTO JAN SMUTS HIGHWAY, LEF TO WIGGINS ROAD, LEFT INTO DUNBAR ROAD, RIGHT INTO BOROUG VENUE AND PROCEED TO THE END POINT AT THE INTERSECTION (PLACE AND STAFFORD CRESCENT. JOURNEY - FROM VICTORIA STREET TAXI STOP TO STARTING POINT	ŔAMP TO BRICKFIELD T INTO BELLAIR ROAD, GH ROAD, RIGHT INTO DF NUBIAN AVENUE AND



Department:

Transport



LGKZNG64-2017-MAR REGION: ALL

Province of KwaZulu-Natal

PROCEED TO RANK NO: 70 ON DUNBAR ROAD.

FROM RANK NO.70 DUNBAR ROAD, ALONG DUNBAR ROAD, CROSS OVER BOOTH ROAD, INTO RIDGE 12.4 VIEW ROAD, LEFT INTO SUNDERLAND ROAD, LEFT INTO UMKUBAAN DRIVE, RETURN ALONG UMKUBAAN DRIVE, RIGHT INTO RIDGE VIEW ROAD, RIGHT INTO BOOTH ROAD, LEFT INTO BELLAIR ROAD, AND PROCEED ALONG BELLAIR ROAD TO THE RANK ON BELLAIR ROAD, AND PROCEED ALONG BELLAIR ROAD, RIGHT INTO JAN SMUTS HIGHWAY, LEFT INTO BRICKFIELD ROAD, LEFT INTO RANDLES ROAD, LEFT INTO AN ON-RAMP TO THE WESTERN FREEWAY (N3), EASTBOUND, ALONG THE N3, LEFT INTO AN OFF-RAMP TO BEREA ROAD NORTH INTO OLD DUTCH ROAD, RIGHT INTO MARKET STREET, RIGHT INTO LEOPOLD STREET, INTO CANONGATE SOUTH TAXI RANK. ALTERNATIVE RIGHT INTO BOTANIC GARDENS ROAD, LEFT INTO BEREA ROAD SOUTH, INTO BEREA ROAD, INTO WEST STREET, LEFT INTO FIELD STREET, LEFT INTO QUEEN STREET, RIGHT INTO VICTORIA STREET TO THE END POINT ON VICTORIA STREET OPPOSITE SOLDIERS WAY BUS RANK AND RETURN AS PER 4 2 OR 4 4 RETURN FROM VICTORIA STREET TAXI STOP TO STARTING POINT: RANK NO: 70 (DUNBAR ROAD) CATO MANORS FROM PICK UP POINT ON VICTORIA STREET, RIGHT INTO QUEEN STREET, RIGHT INTO RUSSEL STREET, LEFT INTO LEOPOLD STREET, INTO CANONGATE ROAD INTO THE WESTERN FREEWAY (N3), WESTBOUND, LEFT INTO AN OFF-RAMP TO BRICKFIELD ROAD, LEFT INTO BRICKFIELD, RIGHT INTO JAN SMUTS HIGHWAY, LEFT INTO BELLAIR ROAD, RIGHT INTO WIGGINS ROAD, LEFT INTO DUNBAR ROAD, ALONG DUNBAR ROAD AND PROCEED TO RANK NO: 70 DUNBAR. INTO GALE STREET, RIGHT INTO MOORE ROAD, LEFT INTO WARWICK AVENUE, [ALONG WARWICK AVENUE, LEFT INTO CANONGATE ROAD AND PROCEED TO CANONGATE SOUTH TAXI RANKI AND **RETURN AS PER 4.2** FROM CANONGATE SOUTH TAXI RANK, INTO CANONGATE ROAD, INTO WESTERN FREEWAY N3, WESTBOUND, LEFT INTO CANONGATE ROAD, INTO AN OFF-RAMP TO BRICKFIELD ROAD, RIGHT INTO JAN SMUTS HIGHWAY, LEFT INTO BELLAIR ROAD PROCEED LEFT INTO BOOTH ROAD, LEFT INTO

RIDGE VIEW ROAD, LEFT INTO SUNDERLAND ROAD, LEFT INTO UMKUBAAN DRIVE, RETURN ALONG UMKUBAAN DRIVE, RIGHT INTO RIDGE VIEW ROAD, ACROSS BOOTH ROAD INTO DUNBAR ROAD AND

			transport Department: Transport Province of KwaZulu-Natal			GAZETTE LGKZNG64-2017- MAR REGION: ALL
1)	App	lication N	lumber: APP0086467	2)	Gazette Number: LG	KZNG64-2017-MAR
3)	ID N	IO . 82100	J MTHETHWA 35492088 SIZWE TAXI ASSOCIATION	4)	Applicant Address: P.O BOX 1861 NEWCASTLE 2940	
5)		sting Lice NO. 65062	nce Holder: EB PHAKATHI 35470085	6)	Existing Licence Hol P.O BOX 11226 NEWCASTLE KWAZULU-NATAL 2940	der Address:
7)	Тур	e of appli	cation: NORMAL TRANSFER	8)	Operating Licence N LGKZN0103000532	umber:
9)			MINIBUS	10)	1 X 15 (SEATED) + 0	(STANDING)
11)	Reg	jion: AMA	JUBA			
12.1	F	PASSING BREUERY	I TO MADADENI ALL SECTION AT OSIZWEI EMPOMPINI TEKU,KHUZANI THEN TURN F THEN USE ANY OTHER AUTHORISED PU MAJUBA REGIONAL OFFICE USE ALL RAM	RIGHT BLIC T	TO JOIN BR2 INTO MA RANSPORT ROUTE V	ADADENI PASSING IA MADADENI SHOPPING
12.2	L F (F E S S / F - / L F	TOWARDS LEFT INTO RANK.RET OSIZWEN RIGHT INT INTO NEW TO AND F ESIMBOM STREET,L SUTHERL AS FORW MANZANA INTO HAR INTO NEW TO AND F ALBERT W LEFT INTO RANK.RET	I TO NEWCASTLE AND RETURNA. FROM C SEMPOMPINI AND JOIN MAIN ROAD P483 O KIRKLANDS STREET,TURN INTO VOORT FURN: SAME AS FORWARD ROUTERESTR I SECTION C,D & F PASS MAKHANYA EMA TO ALLEN STREET LEFT INTO KIRKLAND S (CASTLE TAXI RANK.RETURN: SAME AS F ROM.C. FROM OSIZWENI SECTION C,D & VINI,XOLANI TOWARDS EMPOMPINI AND S EFT INTO HARDING STREET,RIGHT INTO . AND,TURNRIGHT INTO VOORTREKKER ST ARD ROUTERESTRICTION TO AND FROM. A, AND JOIN P483,TURN RIGHT INTO ASIPI DWICK STREET,LEFT INTO MURCHISON S (CASTLE TAXI RANK. RETURN:SAME AS F ROM.E. FROM MNDOZO VIA DICKS,J OIN F VESSELS STREET ,TURN RIGHT INTO FAR D MURCHISON STREET,TURN RIGHT INTO FAR	JOIN N REKKI ICTION FOUR, TREE ORWA E EMA JOIN P ALLEN TREET D.FRC HEPE STREE ORWA 2483,T RADA VOOF RICTIO	V11 TURN RIGHT INTO ER STREET INTO NEW N: NO RESTRICTION T JAKKALSPAN AND JO T, TURN RIGHT INTO N RD ROUTE.RESTRICT THANGINI, EMAROMEI 483, TURN RIGHT INTO I STREET, LEFT INTO INTO NEWCASTLE T MOSIZWENI SECTIO ROAD, ALBERT WESS T, TURN RIGHT INTO N RD ROUTE, RESTRICT URN RIGHT INTO ASII Y STREET, RIGHT INT RTREKKER STREET IN N: NO RESTRICTION	O ALLEN STREET TURN VCASTLE TAXI O AND FROM.B. FROM DIN P483 TURN N11,TURN VOORTREKKER STREET TION: NO RESTRICTION NI, ESITOLO, O HARDWICK AXI RANK. RETURN:SAME N C,D &F PASS KHUZANI, ELS ROAD,TURN RIGHT VOORTREKKER STREET TION:NO RESTRICTION PHEPHE ROAD ,INTO O HARDWICK STREET, ITO NEWCASTLE TAXI TO AND FROM.
12.3	5	STREET,T VOLKRUS	FROM NEWCASTLE TERMINUS TAXI RANK URN LEFT INTO ALLEN STREET,INTO P35 T,PASS AMERSFORT ENTR WITH N11 RO/ O ERMELO TAXI RANK	4T,INT	O N11-4, PASS CHARL	ESTOWN,PASS
12.4	\ F (VOORTEK PARK SUF UTRECHT P34-3(R33 (R33) VIA INTERSEC	N FROM NEWCASTLE TAXI RANK,PROCEE IKER STREET,TURN LEFT TO KIRKLAND S RBURB,TURN LEFT TO N11 TURN RIGHT T ROAD INTERSECTION ENTER P41(R34),T I),VIA STILLWATER BP GARAGE,TURNRIGI BHEKUZULU TOWNSHIP INTO P46(R69),VI CTION INTO P52-3 (R66),VIA MAGUDU,TUR	TREE O P480 URN L HT AT A LOU N LEF	T, TURN RIGHT TO ALL 5, VIA OSIZWENI TO U EFT AT BLOOD RIVER CROSS ROAD BEFOR WSBURG, TURN LEFT T TO N2 INTO PONGO	EN STREET, VÍA ARBOR TRECHT, TURN RIGHT TO INTERSECTION INTO E VRYHEID INTO P523 AT ROASD LA TAXI RANK.
12.5	- 	TO KIRKL STREET, T VOLKRUS M2, OFF T DEVILLIEF ARK CITY COMMISS	LE TO JOHANNESBURG FROM NEWCAST AND STREET,TURN LEFT TO ALLEN STREE URN LEFT TO ALLEN STREET,TURN LEFT T TURN LEFT INTO R23,PASS GREYLINGS D HARROW,INTO ANDERSON,TURN RIGH RS,TURN LEFT INTO WANDERERS,INTO P/ RANK, DEVILLIERS STREET,TURN LEFT H IONER STREET,TURN LEFT INTO SIMMON E WITH SAME ROUTE.	ET,TUI TO N1 TRAD T TO R ARK C ARK C	RN LEFT TO N11 TO R 1 TO R23 UNTIL PIEN BALFOUR,TURN RIGI ISSIK STREET,TURN ITY RANK.RETURN JC SON STREET,TURN RI	23 UNTIL PIENAAR AAR STREET IN HT INTO N3,TURN INTO RIGHT TO DUNEY,DEPART FROM GHT INTO



GAZETTE LGKZNG64-2017-

Transport Province of KwaZulu-Natal

MAR REGION: ALL

12.6 OSIZWENI TO UTRECHT & RETURN (A) FROM OSIZWENI SECTION C,D&E VIA TOP RANK TOWARDS EMPOMPINI JOIN P483 ROAD VIA KUBEKA STAND ESHLAHLENI JACKALASPAN, DICKS TURN OFF MNDOZO SCHOOL KHUMALO STAND, ESITESHINI, RAUTMANS DAIRY STOP, ZIMBUTHU AREA STOP, KWACELE STOP VIA EITHER WHITE CITY EMADALENI TO UTRECHT TAXI RANK. RETURN AS SAME AS FORWARD ROUTE RESTRICTION: NO RESTRICTION TO AND FROM(B) FROM OSIZWENI SECTION VIA MAKHANYA,EMA FOUR P483 ROAD VIA ENYONINI STOP,EMASANGWENI STOP DICKS BUS STOP,ZIMBUTB AREA VIA EITHER WHITE CITY OR EMADELENI UNTIL UTRECHT TAXI RANK.RETURN: SAME AS FORWARD ROUTE. RESTRICTION: NO RESTRICTION TO AND FROM.(C) FROM OSIZWENI C, D &E VIA TOP RANK,EMATHANGINI,EMAROMENI ESITOLO ESIBOMVU XOLANI TOWARDS EMPOMPINI VIA P483 ROAD TO DICK TURN OFF MNDOZO BUS STOP TO MADELENI UNTIL UTRECHT TAXI RANK.RETURN: SAME AS FORWARD ROUTE.RESTRICTION: NO RESTRICTION TO AND FROM.(D)FROM OSIZWENI C, D &E VIA TOP RANK,EMATHANGINI,EMAROMENI ESITOLO ESIBOMVU XOLANI TOWARDS EMPOMPINI VIA P483 ROAD TO DICK TURN OFF MNDOZO BUS STOP TO MADELENI UNTIL UTRECHT TAXI RANK. RETURN: SAME AS FORWARD ROUTE.RESTRICTION: NO RESTRICTION TO AND FROM.(D)FROM OSIZWENI SECTION C,D &E VIA KHUZANI,MANZANA & JOIN MAIN ROAD TO P483 DICKS TURN OFF MNDOZO BUS STOP ZIMBUTHU AREA,KWACELE STOP VIA WHITE CITY OR EMADELENI UNTIL UTRECHT TAXI RANK. RETURN:SAME AS INWARD ROUTE.RESTRICTION: NORESTRICTION TO AND FROM.

			transport Department: Transport Province of KwaZulu-Natal			GAZETTE LGKZNG64-2017- MAR REGION: ALL
1)	Ар	plication N	Number: APP0086494	2)	Gazette Number: LG	KZNG64-2017-MAR
3)	ID As	NO. 57041	VULAMEHLO TAXI OWNERS	4)	Applicant Address: P.O BOX 10799 UMKOMAAS 4170	
5)		isting Lice NO. 72080	ence Holder: NH MQADI 35608084	6)	Existing Licence Hol PO BOX 10799 UMKOMAAS KWAZULU-NATAL 4170	der Address:
7)	Ту	pe of appli	ication: NORMAL TRANSFER	8)	Operating Licence N LGKZN1003000538	umber:
9)	Ve	hicle Type	: MINIBUS	10)	1 X 14 (SEATED) + 0	(STANDING)
11)	Re	gion: UGU	J-OGWINI			
12.1		DUDUDU	TO DURBAN			
	FROM DUDUDU TAXI RANK PICK-UP PASSENGERS FROM ALL MAIN SUCH AS D1112 AND OTHER UNMARKED ROADS, THEN DRIVE ALONG ROAD NUMBER P77 BECOMING P77/ 0 WHICH BECOMES P197/3 TURN RIGHT INTO ROAD NUMBER P78 THEN LEFT INTO N2 FREEWAY TOWARDS NORTH AND DRIVE ALONG AS STATED IN ROUTE1 ABOVE.				0 WHICH BECOMES	
	ALTERNATIVELY: ALONG P197/3 TURN RIGHT INTO P188 THEN LEFT INTO N2 FREEWAY NORTH AND PROCEED AS STATED IN ROUTE 1 ABOUVE.					
		FREEWA	E ROUTE: IMBER 68A IN DURBAN DRIVE BACKWARDS Y EITHER TURN RIGHT INTO ROAD NUMBE ID NUMBER P78 TOWARDS THE LEFT THEI RWARD ROUTE.	R P18	8 OR TAKE AN OFF R	AMP AT UMKOMAAS AND

		transport Department: Transport Province of KwaZulu-Natal		GAZETTE LGKZNG64-2017- MAR REGION: ALL
1)	Application	Number: APP0086504	2)	Gazette Number: LGKZNG64-2017-MAR
3)	Applicant: B		2) 4)	Applicant Address:
	ID NO. 69112		-,	PO BOX901 HOWICK 3290
5)	Existing Lice ID NO. 66071	ence Holder: LA KHUMALO 170495085	6)	Existing Licence Holder Address: PO BOX9011 HOWICK 3290
7)	Type of appl	ication: NORMAL TRANSFER	8)	Operating Licence Number: LGKZN0403001464
9)	Vehicle Type	e: MINIBUS	10)	1 X 15 (SEATED) + 0 (STANDING)
<u> </u>	<u>, </u>	GUNGUNDLOVU		
12.1	RIGHT IN HOSPITA TURN RIC BOSTON RIGHT IN HIGHWAY INTO MAI TILL PAS MPOPHO FROM W/ MANDEL/ (R617) BC TURN LEI STRAIGH HALFWAY GREEND/ GUSH AV AND PRC SOMME S	TO R103 MAIN STREET AND THEN PASS T L (ENKAMBINI), GREENFIELD, ESOKENI A GHT AT TRAFFIC LIGHTS AT MERRIVALE S ROAD AND THEN PASS SATAN STORES, T TO MANDELA HIGHWAY, TURN RIGHT INT Y THEN TURN LEFT INTO MHLONGO ROAD NDELA HIGHWAY THEN PASS MPOPHOME S TRANSITS TAXI RANK AT ANGLICAN CHU MENI CEMENTARY AND WARD 8 (EMASH ARD 8 (EMASHINGENI), MPOPHOMENI CE A HIGHWAY TILL PASS MPOPHOMENI CE A HIGHWAY TILL PASS MPOPHOMENI TAX DSTON ROAD AND THEN FOLLOW FORWA FT INTO MORLING STREET, TURN RIGHT I T CROSS HARVARD STREET, BELL STREE Y TOYOTA, MINI MARKET, ROMAN CATHOI ALE SHOPPING CENTRE AND THEN RETU E AT MINI MARKET, TURN RIGHT INTO MA ICEED LEFT INTO MAIN STREET AND TURI STREET TAXI RANK.	HE FO ND TH HELL S TUMBL O TAM O AT ST SNI TA URCH INGEN HENTA I RANK RD RC NTO S ST ANE LIC CH RN ALC RE ST N RIGH	SERVICE STATION, TURN RIGHT INTO R617 E ROAD, EMAKANINI, N.P.B. AND THEN TURN BO ROAD, TURN LEFT INTO CHRIS HANI T. ANNE TRANSITS TAXI RANK, TURN RIGHT (I RANK PROCEED ALONG THE SAME ROAD THEN PROCEED TO EBUMNANDINI, I). ARY AND EBUMNANDINI OPERATE ALONG (AND EMHLANGENI THEN TURN RIGHT INTO OUTE TILL CROSS UMNGENI BRIDGE AND THEN OMME STREET TAXI RANK THEN PROCEED O THEN TURN LEFT INTO MAIN STREET PASS URCH, SUNFIELD AND THEN TURN LEFT INTO ONG MAIN STREET TILL TURN LEFT INTO REET, TURN RIGHT INTO KARKLOOF ROAD IT INTO MORLING STREET AND TURN INTO
12.2	BOSTON THEN OP FROM MA FREEWA STOP SIG BACK TO	ERATE AS PER ROUTE (2) TO MASUKWAN ASUKWANE TAXI RANK, TURN LEFT INTO (Y (WEST BOUND) AND THEN PROCEED TII SN, TURN LEFT INTO (R617) BOSTON ROAI MPOPHOMENI.	GHT T IE TAX (M70) (LL HO\ D AND	O JOIN (N3) FREEWAY (EAST BOÙND) ÁND I RANK IN PIETERMARITZBURG. CHURCH STREET, TURN LEFT TO JOIN (N3) WICK AND UNDERBERG OFF RAMP, AT THE THEN OPERATE AS PER FORWARD ROUTE
12.3	(R103) M/ (R103) OL PROCEEI FROM HII	AIN STREET AND THEN OPERATE AS ROU D HOWICK ROAD AND TURN LEFT INTO (I D TILL HILTON COLLEGE MAIN ENTRANCE _TON COLLEGE (MAIN ENTRANCE) PROCE	TE (2) M80) H EED AL	HT INTO HARVARD STREET, TURN RIGHT INTO TILL CEDARA INTERCHANGE AND TURN INTO ILTON AVENUE PASS HILTON CENTRE AND .ONG (M80) HILTON AVENUE TILL TURN RIGHT
	PROCEEI ZEERDEF AND TUR	D TILL HOWICK AND UNDERBERG OFF RA RBERG ROAD AND THEN OPERATE AS PE	amp at R for Ght in	WARD ROUTE TILL CROSS UMNGENI BRIDGE TO SOMME STREET TAXI RANK AND THEN

			transport Department: Transport Province of KwaZulu-Natal			GAZETTE LGKZNG64-2017- MAR REGION: ALL
1)	Ар	plication	Number: APP0086505	2)	Gazette Number: LG	KZNG64-2017-MAR
3)	ID As	NO . 83031	LN ZONDI 15852089 : EDENDALE ESIGODINI TAXI DN	4)	Applicant Address: 5 STONEY HOUSE R HAYFIELDS, PMBUR KWA ZULU NATAL 3201	
5)			ence Holder: PP ZONDI 300833080	6)	Existing Licence Hol P.O.BOX 743 EDENDALE PIETERMARITZBUR(
					3217	
7)	Ту	pe of appl	ication: NORMAL TRANSFER	8)	Operating Licence N LGKZN0403001665	umber:
9)	Ve	hicle Type	e: MINIBUS	10)	1 X 15 (SEATED) + 0	(STANDING)
11)	Re	gion: UMC	GUNGUNDLOVU			
12.1	I	EDENDAI RETEIF S FROM DE STREET I	GIGODINI TERMINUS THROUGH GEORGE LE ROAD RIGHT INTO LONGMARKET STF TREET TERMINAL. ESTINATION ALONG PIETERMARITZ STRE LEFT INTO EDENDALE ROAD TO MUNICIF ENI TERMINUS.	REET LE	FT INTO RETIEF STRE	ET TO DESTINATION AT
12.2 EDENDALE ROUTE FROM GEORGETOWN LIBRARY TERMINUS THROUGH GEORGETOWN MUNICIPAL ROAD 7 TO EDENDALE ROAD. RIGHT INTO LONGMARKET STREET LEFT AT RE LEFT AT PIETERMARITZ STREET TO DESTINATION AT ASMALLS CAR PARK SITE OFF PIET STREET. FROM DESTINATION ALONG PIETERMARITZ STREET LEFT INTO WEST STREET. I LOOP STREET LEFT INTO EDENDALE TO MUNICIPAL ROAD 7 THROUGH GEORGETOWN R ORIGIN AT GEORGETOWN LIBRARY TERMINUS.			LEFT AT RETIEF STREET E OFF PIETERMARITZ T STREET. RIGHT INTO			
12.3 FROM TERMINUS AT ENHLAZATSHE THROUGH GEORGETOWN ROA INTO EDENDALE ROAD RIGHT AT LONGMARKET STREET LEFT AT RI PIETERMARITZ STREET TO DESTINATION POINT AT ASMALLS CAR F FROM DESTINATION ALONG PIETERMARITZ STREET LEFT INTO WES STREET LEFT AT EDENDALE ROAD TO MUNICIPAL ROAD 7 THROUG ENHLAZATSHE TERMINUS.		LEFT AT RETIEF STR ALLS CAR PARK OFF T INTO WEST STREE	EET LEFT AT PIETERMARITZ STREET. I RIGHT AT LOOP			
12.4	ŀ	1. SMERC	D TO PIETERMARITZBURG.			
		MUNICIP LEFT AT FROM DE STREET I	IERO TERMINUS AT WATERWORKS THR AL ROAD 7 TO EDENDALE ROAD RIGHT A PIETERMARITZ STREET TO DESTINATIOI STINATION ALONG PIETERMARITZ STRE LEFT INTO EDENDALE ROAD TO MUNICIF 'ERMINUS AT WATERWORKS.	AT LONC N AT AS EET LEF	GMARKET STREET LE MAL'S CAR PARK OFF T INTO WEST STREE	FT AT RETIEF STREET PIETERMARITZ STREET FRIGHT AT LOOP

			transport Department: Transport Province of KwaZulu-Natal		GAZETTE LGKZNG64-2017- MAR REGION: ALL
1)		•	Number: APP0086510	2)	Gazette Number: LGKZNG64-2017-MAR
3)	١D.	NO. 73081 Sociation:		4)	Applicant Address: 44 COMRINK ROAD RIDGE PARK 3201
5)		isting Lice NO. 56100	nce Holder: NKALA MG 35437087	6)	Existing Licence Holder Address: P O BOX 424 EDENDALE PIETERMARITZBURG 3217
7)	Ту	pe of appli	cation: NORMAL TRANSFER	8)	Operating Licence Number: LGKZN0403001641
9)	Ve	hicle Type	: MINIBUS	10)	1 X 15 (SEATED) + 0 (STANDING)
, <u> </u>		<u> </u>	GUNGUNDLOVU		
12.1		DAMBUZA	Α.		
		CENTRE) ROUTE: I BOSHOFF		IDA (E	EDENDALE), LANGALIBALELE (LONGMARKET),
		- JOBE BI	ND: FROM PROFESSOR NYMBEZI (SYMON: JTCHERY (KPE0016). PIETERMARITZBURG, PINE, MOSES MABH		NTRE) TAXI TERMINAL (KPC0093) TO DAMBUZA EDENDALE), MR7, MACHIBISA, DAMBUZA.
		ALTERNA	TE ROUTINGS.		
	INBOUND: DAMBUZA, MACHIBINI, MR7, MOSES MABHIDA (EDENDALE), LANGALIBALELE (LONGAMARKET), RETIEF, CHURCH. B. DAMBUZA, MACHIBISA, MR7, MOSES MABHIDA (EDENDALE), LANGALIBALELE (LONGMARKET). C. PIETERMARITZ, GARFIELD, CHURCH DAMBUZA, MACHIBISA, MR7, MOSES MABHIDA, (EDENDALE), LANGALIBALELE(LONGMARKET), PIETERMARITZ, SYMONS, CHURCH, BOSHOFF.				
	OUTBOUND: PIETERMARITZ, WEST STREET BUS/TAXI STATION, WEST JABU NDLOVU (LOOP), MOSES MABHIDA (EDENDALE), MR7, MACHIBISA, DAMBUZA. B. PIETERMARITZ, WEST STREET BUS/TAXI STATION, WEST, BURGER, MOSESE MABHIDA (EDENDALE), MR7, MACHIBISA, DAMBUZA. C. PIETERMARITZ, WEST STREET BUS/TAXI STATION, WEST, PRINCE ALFRED, CAMPSDRIFT, MOSES MABHIDA (EDENDALE), MR7, MACHIBISA, DAMBUZA				
		AND MAC	LOADING OF PASSENGERS ALONG MR7	ROUTE	PERMITTED BETWEEN THE CALUZA ROAD E AND OUTBOUND ROUTE). ON THIS SECTION PERMITTED.

		transport Department: Transport		GAZETTE LGKZNG64-2017- MAR	
	Statement State	Province of KwaZulu-Natal		REGION: ALL	
1)	Application I	Number: APP0086045	2)	Gazette Number: LGKZNG64-2017-MAR	
	Applicant: M ID NO. 70071 Association:		4)	Applicant Address: PO BOX 275 KWANGWANASE 3973	
	Existing Lice ID NO. 60120	ence Holder: M VILANE 095666086	6)	Existing Licence Holder Address: 1329 NGQASE STREET DHLAMINI SOWETO KWA-ZULU NATAL 1868	
7)	Type of appl	ication: DECEASED TRANSFER	8)	Operating Licence Number: LKNKZN0121356	
9)	Vehicle Type	: NOT AVAILABLE	10)	1 X 15 (SEATED) + 0 (STANDING)	
11)		KHANYAKUDE			
12.1	1 ROUTE 1. FROM KWANGWANASE TO DURBAN TAXI RANK We take R22/5 West Road, straight to Phelindaba cycle, turn left to R22, pass Ngutshane, pass Mseleni, Mbazwana, pass Lower Mkuze, Mduku, pass Hluhluwe, straight to West Road, turn left to N2, South pass Mfekayi, Mtubatuba, pass Mbonambi, to Mandeni and only drop passengers, pass Stanger Taxi Rank, Empangeni, Maharini, Gingindlovu, Stanger Road to Durban, Mhlanga to the robod near Casino, we take Argui Street, we pass train bridge, turn left R102, Mngeni Road, pass Durban Station to the YMCA Taxi and return using the same route				
12.2	ROUTE 2. FROM KWANGWANASE TO EMPANGENI B TAXI RANK We take R22/5 West Road, straight to ePhelindaba cycle and continue to R522/5, pass Skhemele and cross Pongola River, pass Malwalwa Boom gate pass Bhambanana and turn left to R522/1 to Jozini pass Nkokoni, turn left to N2 South, straight N2, pass Mkuze, pass Babayalaa Hotel, pass Hluhluwe, pass Mtuba, via Mbonambi, pass Nseleni straight N2 Y-Junction, turn right to R102, we go straight to the second robot, turn left, take right to Tanner Road, turn left to B-Rank and return to same route				
12.3	FROM KV We take F pass Mak	ROUTE 3. FROM KWANGWANASE TAXI RANK TO MKUZE TAXI RANK We take R22/5 West Road, straight to Phelindaba cycle, take R522/5 West, pass Scabazini, pass Skhemelele, pass Makwakwa, pass Bhambanana, turn to R22/51 pass Jozini, Nkonkoni, turn left to N2 South, drive 12km, turn leftto Mkuze Taxi Rank and return on the same route			
12.4	ROUTE 4. FROM KWANGWANASE TAXI RANK TO INGWAVUMA TAXI RANK We take R22/5 West Road, pass Phelindaba cycle, we take R522/5 straight to Scabazini, pass Skhemelele pass Makwakwa, Bhambanana and proceed straight Ingwavuma ropad, pass Ntabeyengwe to Ingwavuma Taxi Rank and return to the same route				
12.5	We take F	VANGWANASE TAXI RANK TO SKHEMELEL 222/5 West Road, pass Zangomeni, pass Nonc ass Scabazini, pass Mtikini and Skhemelele ar	lwayiz	a, pass Phelindaba cycle, proceed straight to	

X		transport Department: Transport Province of KwaZulu-Natal		GAZETTE LGKZNG64-2017- MAR REGION: ALL
12.6	We take R	ANGWANASE TAXI RANK T 22/5 West Road, pass Pheling	laba Cycle, proceed straight to R5	522/5, pass Scabazini, Shangwana, et, direct and return to the same route
12.7	We take R	/ANGWANASE TAXI RANK T 22/5 West Road, via Phelinda	ba Cycle, return left to R22/0, pas	s Nsalamanga High School via General i Rank, direct and return on the same
12.8	ROUTE 8. FROM KWANGWANASE TAXI RANK TO MANZENGWENYA RURAL We take R22/5 West Road, pass Zangomeni, Kwa-Nondwayiza, pass Phelindaba cycle, turn left to R22/0, pass Kofi Primary, Vilance Nsalamanga High School, pass Egagasini, Ngutshana, left to D1849 straight to D1849, pass Makatsini, Maphoyiseni, Emthuzini, pass Hlahlamba straight to Chithimuzi and Manzengwenya Primary School and direct and return to the same route			
12.9	We take R	ANGWANASE TAXI RANK T	01881, pass Shayiana High Schoo	ol, pass Zamaleka to Masinga Home
12.10	We take R Lezangom	ANGWANASE TAXI RANK T 22/5 Eastern / North Lala Lod a, turn left Road no munber to	O KWAPHUZAMINI BORDER PO ge, pass Star of the Sea High Sch Kwaphuza Border, pass Nazareti st direct and return on the same ro	ool near Border right to Soka h Church Temple and Mthwethwa Old
12.11	We take R boom gate Phongola pass Sprin	ANGWANASE TO G.P.TAXI 22/5 West Road pass Phelind straight to Bhambanana to Jo pass Tshejuba Hospital, pass gs, pass Benoni via Germisto	aba Cycle, proceed straight to R5. zini Dam, proceed straight to Nko Ermelo we proceed to R17 Bethal	22/5 pass Skhemelele to Makwakwa onkoni and right to N2, North pass I pass Trichard via King Rose Lesley, ight, turn to Walmarus Street, turn to route.

		transport Department: Transport Province of KwaZulu-Natal			GAZETTE LGKZNG64-2017- MAR REGION: ALL
1)	Application N	Number: APP0086415	2)	Gazette Number: LG	GKZNG64-2017-MAR
3)	Applicant: LJ ID NO. 52020 Association: ASSOCIATIO	40240084 OSIZWENI UTRECHT B.TAXI	4)	Applicant Address: P O BOX 507 UTRECHT KWAZULU-NATAL 2980	
5)	Existing Lice ID NO. 70012	nce Holder: S R PHENYANE 25489088	6)	Existing Licence Ho P O BOX 51377 OSIZWENI NEWCASTLE KWA-ZULU NATAL 2952	Ider Address:
7)	Type of appli	cation: DECEASED TRANSFER	8)	Operating Licence N	umber: LKNKZN0122420
9)	Vehicle Type	: NOT AVAILABLE	10)	1 X 15 (SEATED) + 0	(STANDING)
11)	Region: AMA	JUBA			
12.1	From Mak turn left Os into MR48	hanya Taxi Rank in Osizweni along OA7 SIZ3 Street, turn right into OB77 Street, i 3, turn right into Albert Wessels Street, t Street, left into Kirkland Street, right into	turn right into urn right into	o OB2 Street, turn left i Hardwick Street, turn	nto OSIZ1 Street, turn left left into Harding Street, right

		transport Department: Transport Province of KwaZulu-Natal		GAZE LGKZNG64 MAR REGION: A	-2017- LL
1)	••	Number: APP0085527	2)	Gazette Number: LGKZNG64-201	
3)	ID NO. 6207	MV MABASO 7110853087 n: KLIPRIVER TAXI ASSOCIATION	4)	Applicant Address: PO. BOX 246 COLENSO 3360	
5)		cence Holder: C MABASO 4285694083	6)	Existing Licence Holder Address PO BOX 246 COLENSO KWAZULU-NATAL	;;
				3360	
7)	Type of app	plication: DECEASED TRANSFER	8)	Operating Licence Number: LGKZN0303000109	
9)	Vehicle Typ	be: MINIBUS	10)	1 X 15 (SEATED) + 0 (STANDING)
11)	Region: UT	HUKELA			
12.1	LADYSN	/ITH TO WEENEN.			
	INBOUN	ID.			
	FROM LYELL STREET TAXI RANK, TURN LEFT INTO QUEEN STREET, TURN LEFT INTO LYELL STREE ALONG LYELL STREET, TURN LEFT INTO N11, ALONG N11, INTO R103, PROCEED ALONG R103, TURI LEFT INTO R74, PROCEED ALONG R74, TURN LEFT INTO ANDRIES PRETORIUS STREET, TURN LEFT INTO RETIRF STREET, TURN LEFT INTO VALLEY STREET TAXI RANK IN WEENEN.			R103, TURN	
	ОИТВО	JND.			
	ANDRIE PROCEI	VEENEN TAXI RANK IN VALLEY STREET, IS PRETORIOUS STREET, TURN RIGHT II ED INTO R103, TURN LEFT INTO N11, INT INK IN LADYSMITH.	NTO R74,	PROCEED AND TURN RIGHT INTO	D R103,
12.2	TURN LI TURN LI	YELL STREET TAXI RANK TURN LEFT IN EFT INTO N11 AND PROCEED ALONG N1 EFT INTO WINTERTON ROAD R616 PROG RTON TAXI RANK.	11, TURN F	RIGHT INTO R616 PROCEED ALON	NG R616
	TURN R	UND: VINTERTON TAXI RANK TURN LEFT INTC IGHT INTO R616 TURN LEFT INTO R103 NTO LYELL STREET UNTIL THE TAXI RAN	TURN LEF		
12.3	LADYSN	/ITH TO GREYTOWN.			
	INBOUN	ID.			
	LEFT IN	YELL STREET TAXI RANK TURN LEFT IN TO N11 AND PROCEED ALONG N11 AND ND TURN RIGHT INTO BELL STREET, TU	INTO R10	3 AND TURN LEFT INTO R74 INTO	O MUDEN
	OUTBO	JND.			
	PROCE	JMHLANGENI TAXI RANK TURN RIGHT IN ED ALONG MUDEN ROAD AND TURN INT RN LEFT INTO N11 AND PROCEED ALON	O R74 TU	RN RIGHT INTO R103 PROCEED A	ALONG R103

		transport Department: Transport Province of KwaZulu-Natal	GAZETTE LGKZNG64-2017- MAR REGION: ALL
12.4	LADYSMI	TH TO NEWCASTLE.	
	INBOUND).	
	LEFT INTO	ELL STREET TAXI RANK TURN LEFT INTO QUEEN STREET, TURN INT O CRAWSHAW ROAD, CRAWSHAW ROAD TURN INTO NEWCASTLE R O ALONG NEWCASTLE ROAD N11 AND TURN LEFT INTO ATTEN STRE D STREET TURN RIGHT INTO NEWCASTLE RANK INTO TERMINUS ST	OAD INTO N11 AND ET AND TURN INTO
		ND.	
	RIGHT IN ROAD N1 DROP AN	WCASTLE TAXI RANK IN TERMINUS STREET AND TURN LEFT INTO K TO ATTEN STREET, TURN RIGHT INTO NEWCASTLE ROAD N11. PROU 1 TURN RIGHT INTO THOMPSON ROAD ALONG THOMPSON ROAD IN ID TURN RIGHT INTO ALFRED STREET AND TURN LEFT INTO CRAWS TAXI RANK.	CEED ALONG NEWCASTLE TO ILLING ROAD AND
12.5	LADYSMI	TH TO DUNDEE.	
	INBOUND).	
	INTO CRA TURN RIG RIGHT IN	ELL STREET TAXI RANK TURN LEFT INTO QUEEN STREET, TURN INT AWSHAW ROAD INTO NEWCASTLE ROAD N11 PROCEED ALONG NEW GHT INTO R602 ROAD ELANDSLAAGTE ALONG R602 ROAD TURN RIG TO R68 KARILANDMAN STREET, TURN LEFT INTO VICTORIA STREET AND PROCEED ALONG SMITH STREET AND TURN LEFT INTO DUNDE	VCASTLE ROAD N11 AND HT INTO R614 AND TURN , TURN LEFT INTO SMITH
	OUTBOUI	ND.	
	INTO VIC [®] TURN LEI NEWCAS [®] ROAD. FI	INDEE TAXI RANK TURN RIGHT INTO SMITH STREET, TURN INTO SMI TORIA STREET R68. VICTORIA STREET R68 TURN RIGHT INTO KARIL FT INTO R614 AND PROCEED ALONG R614 TURN LEFT INTO R602. TU TLE ROAD N11 AND PROCEED ALONG NEWCASTLE ROAD N11 TURN ROM THOMPSON ROAD TURN INTO ILLING ROAD AND DROP OFF AN STREET PROCEED ALONG ALFRED STREET AND TURN LEFT INTO CI XI RANK.	ANDMAN STREET R68 JRN LEFT INTO LEFT INTO THOMPSON D TURN RIGHT INTO
12.6	LADYSMI	TH TO ESTCOURT.	
	INBOUND).	
		ELL STREET TAXI RANK, TURN LEFT INTO QUEEN STREET, TURN LE FT INTO R103, PROCEED R103 INTO HARDING STREET, TURN LEFT II	
	оитвои	ND.	
	STREET,	TCOURT TAXI RANK, TURN LEFT INTO ALEXANDRA STREET, TURN L INTO R103, PROCEED ALONG R103, TURN LEFT INTO N11, INTO LYEI AND TURN RIGHT INTO LYELL STREET.	EFT INTO HARDING LL STREET, ALONG LYELL
12.7	ALONG L' PROCEEI LEFT INTO TURN LEI	ELL STREET TAXI RANK, TURN LEFT INTO QUEEN STREET, TURN LE YELL STREET, TURN LEFT INTO N11, INTO R103, PROCEED ALONG R O ALONG N3, TURN RIGHT INTO CHURCH STREET, TURN RIGHT INTO O BOOM STREET, LEFT INTO RETIEF STREET, TURN RIGHT INTO PIE FT INTO BOSHOFF STREET, TURN RIGHT INTO CHURCH STREET, TU RN LEFT INTO PIETERMARITZ STREET, TURN LEFT INTO PINE STRE	103, TURN LEFT INTO N3, DEAST STREET, TURN TERMARITZ STREET, RN RIGHT INTO OTTO
	TURN RIC PROCEEL COLENSC	ND: NE STREET TAXI RANK, TURN LEFT INTO CHURCH STREET, TURN LE GHT INTO VICTORIA STREET, TURN LEFT INTO BOSHOFF STREET, IN D ALONG, TURN LEFT INTO N3 FREEWAY, PROCEED ALONG N3 FREE D, OFF JOIN R103, PROCEED ALONG N11, INTO LYELL STREET, ALON TO LYELL STREET TAXI RANK	TO THE CIRCLE, EWAY, TURN LEFT INTO

		transport Department: Transport Province of KwaZulu-Natal	GAZETTE LGKZNG64-2017- MAR REGION: ALL
12.8	LADYSM	ITH TO HARRISMITH.	
	INBOUND	Э.	
	TURN RI TURN LE ROAD, IN	YELL STREET TAXI RANK, TURN LEFT INTO QUEEN STREET, TURN GHT INTO PORT ROAD, OR FROM LYELL STREET TAXI RANK, TURN FT INTO LYELL STREET, TURN RIGHT INTO KING STREET, ALONG NTO HARRISMITH ROAD R103, PROCEED ALONG HARRISMITH ROA 103, INTO HARRISMITH TAXI RANK IN MARCLEECHNIA STREET.	N LEFT INTO QUEEN STREET, KING STREET, INTO PORT
	OUTBOU	IND.	
	HARRISM	ARRISMITH TAXI RANK IN MARCHECHNIA STREET CORNER, GARVI MITH STREET ROAD R103, PROCEED ALONG HARRISMITH ROAD R REET, ALONG KING STREET, TURN RIGHT INTO LYELL STREET RAI	103, INTO PORT ROAD, INTO
12.9	STREET, R103, AL STREET PHUTHA RIGHT IN HARRISM TURN LE MPUMAL ROUTE P385, N3 BHAMBA TERMINA MASUKW N3, P385 (CAMPEF (UMLAAS CHURCH (CAMPEF (UMLAAS BOSHOF ALTERNA (UMLAAS P418, N3 OFFLOAI OF THE I MPUMAL ROUTE 2 P418, CH	IITH TO QWAQWA INBOUND FROM: LYELL STREET TAXI RANK, TUF, TURN LEFT INTO DEATE STREET, INTO HARRISMITH ROAD, TURN ONG HARRISMITH R103 ROAD, INTO R527 PROCEED R527, TURN L QWAQWA, PROCEED ALONG MAMLOOT STREET INTO PHUTHADIT AND MOTEBANG STREET TAXI RANK IN QWAQWA OUTBOUND FROD DITSHABA, CORNER MAMDOI STREET AND MOTEGANG STREET, INTO R527 ROAD, PROCEED ALONG R527 ROAD, INTO MARCKECHN MITH ROAD, PROCEED ALONG R527 ROAD, INTO MARCKECHN MITH ROAD R103, PROCEED ALONG R527 ROAD, INTO MARCKECHN MITH ROAD R103, PROCEED ALONG HARRISMITH R103, INTO PORT FT INTO LYELL STREET, TURN RIGHT INTO LYELL STREET TAXI RANK IN QWALANGA - PIETERMARITZBURG, 22065P22068T10052032, KZNBRCDBI 1.MPUMALANGA - PIETERMARITZBURG (VIA CHURCH STREET)INBO, N3/P338 (UMLAAS ROAD) INTERCHANGE, N3, MARKET ROAD INTER THA (GREYTOWN), CHURCH, MASUKWANA (EAST), BOOM STREET AL (KPC0013)OUTBOUND: FROM BOOM / TAXI TERMINAL (KPC0013) VANA STREET (EAST), ECHO ROAD, ORTHMANN, N3, N3/P338 (UMLA ALTERNATIVE - INBOUND(A) P385, N3, P418, CHURCH STREET, VR RDOWN TAXI RANK KPX0021, VR PLANK SQUARE, SHEPSTONE, BI S ROAD) INTERCHANGE, N3, MARKET ROAD INTERCHANGE, N3, BH I STREET, MASUKWANA (EAST), BOOM STREET, MASUKWANA (EAST), ECHO, OF S ROAD), INTERCHANGE, N3, MARKET ROAD INTERCHANGE, N3, BH I STREET, RETIEF STREET, PIETERMARITZ STREET, PINE SATIVE OUTBOUND BOOM STREET, MASUKWANA (EAST), ECHO, OF S ROAD), INTERCHANGE, P418, CHURCH STREET, VR PLANK SQUAF, SHEPSTONE, BI SAOAD), INTERCHANGE, P418, CHURCH STREET, VR PLANK SQUAF, P385RESTRICTIONSALONG MARKET ROAD INTERCHANGE, N3, AF I, BOOM STREET, RETIEF STREET, PIETERMARITZ STREET, PINE SATIVE OUTBOUND BOOM STREET, MASUKWANA (EAST), ECHO, OF S ROAD), INTERCHANGE, P418, CHURCH STREET, VR PLANK SQUAF, P385RESTRICTIONSALONG MARKET ROAD, OFF-RAMP TO MARKI P385, N3, P418, CHURCH STREET, PINE SATIVE OUTBOUND BOOM STREET, MASUKWANA (EAST), ECHO, OF S ROAD), INTERCHANGE, P418, CHURCH STREET, VR PLANK SQUAF, P385RESTRICTIONSALONG MARKET ROAD, OFF-RAMP TO MARKI P385, N3, P418, CHURCH STREET, VR PLANK SQUAF, CAMPERDOWN TAXI RA	LEFT INTO HARRISMITH EFT INTO MOMLOOT SHABA CORNER MAMDOI DM APPROVED TAXI RANK IN NTO MAMPOI STREET, TURN IA STREET, INTO ROAD, INTO KING STREET, ANK N0000710 DUND: FROM MPUMALANGA, ERCHANGER, N3, TO BOOM / RETIEF TAXI , BOOM STREET, AAS ROAD), INTERCHANGE, PLANK SQUARE SHOP, P418, N3 / P338 IAMBATHA (GREYTOWN), REET, VR PLANK SQUARE SISHOP, P418, N3 / P338 RMITAGE, CHATTERTON, STREET, BOOM STREET RTHMANN, N3, N3 / P338 RE, SHEPSTONE, BISHOP, ET ROAD, ON-RAMP, ONLY GERS ALONG THIS SECTION 711 MALANGA ROUTE: P385, N3, (ADJACENT TO

	transport Department: Transport Province of KwaZulu-Natal	GAZETTE LGKZNG64-2017- MAR REGION: ALL
12.10	16.LADYSMITH TO BERGVILLE INBOUND: FROM LYELL STREE STREET, ALONG LYELL STREET, TURN LEFT INTO N11, ALONG ALONG R616, TURN LEFT INTO R74, TURN LEFT INTO KINGSW STREET, TURN LEFT INTO WEST STREET, ALONG WEST STRE RANK IN BERGVILLE OUTBOUND: FROM APPROVED TAXI RAN TURN RIGHT INTO SHAWATT STREET, TURN RIGHT INTO SOL STREET, TURN RIGHT INTO R74, TURN RIGHT INTO R616, PRO R103, TURN LEFT INTO N11, INTO LYELL STREET, TURN RIGH MPUMALANGA - MATATIELE, 22065P22019010052040, KZNBRO ROUTE 6. MPUMALANGA TAXI RANK TO MATATIELE INBOUND RANK, TURN RIGHT TO MEYIWA ROAD, TURN LEFT TO GEORG PIETERMARITZBURG, TURN OFF TO R56 UMLAAS ROAD ROUTE: RICHMOND, IXOPO, UMZIMKHULU, KOKSTAD TO OFF DESTINATION: MATATIELE, MARKET STREET, STATION ROAD, MA ROUTE: UMLAAS ROAD, CAMPERDOWN, CATO RIDGE GEORG DESTINATION: MPUMALANGA TOWNSHIP AND EMALANGENI MPUMALANGA - HAMMERSDALE, 22065P22065P00052043, KZN ROUTE 7.MPUMALANGA TAXI RANK TO HAMMARSDALE AND F MPUMALANGA TAXI RANK ON MEYIWA MAIN ROAD, TURN LEF STREET, TURN RIGHT P385, RIGHT TURN KELY ROAD, TURN LEF STREET, TURN RIGHT P385, RIGHT TURN KELY ROAD, TURN LEF STREET, TURN RIGHT P385, RIGHT TURN KELY ROAD, TURN LEF STREET, TURN RIGHT P385, RIGHT TURN KELY ROAD, TURN LEF STREET, TURN RIGHT P385, RIGHT TURN KELY ROAD, TURN LEF STREET, TURN RIGHT P385, RIGHT TURN KELY ROAD, TURN LEF STREET, TURN RIGHT P385, RIGHT TURN KELY ROAD, TURN LEF STREET, TURN RIGHT P385, RIGHT TURN KELY ROAD, TURN LEF STREET, TURN RIGHT P385, RIGHT TURN KELY ROAD, TURN LEF STREET, TURN RIGHT P385, RIGHT TURN KELY ROAD, TURN LEF STREET, TURN RIGHT P385, RIGHT TURN KELY ROAD, TURN LEF STREET, TURN RIGHT P385, RIGHT TURN KELY ROAD, TURN LEF STREET, TURN RIGHT P385, RIGHT TURN KELY ROAD, TURN LEF STREET, TURN RIGHT P385, RIGHT TURN KELY ROAD, TURN LEF STREET, TURN RIGHT P385, RIGHT TURN KELY ROAD, TURN LEF STREET, TURN STANFIELD LANE, RIGHT INTO HILL STREET,	G N11, TURN RIGHT INTO R616, PROCEED /AY STREET, TURN RIGHT INTO SOUTH EET, TURN LEFT INTO APPROVED TAXI ik in bergville, into high street, jth street, turn left into kingsway OCEED ALONG R616, TURN LEFT INTO T INTO LYELL STREET TAXI RANK CDBN0000717 FORWARD ORIGIN: MPUMALANGA TAXI GEDALE ROAD, JOIN R103, N3 TO LOAD. , INTO MATATIELE TAXI RANK OUTBOUND RKET ROAD, 56 TO UMLAAS ROAD GEDALE NBRCDBN0000720 ELANGENI INDUSTRIES FROM (ORIGIN): FT 2011 STREET, TURN RIGHT 74095 LEFT ANDERSON ROAD ELANGENI LU UNITS WITHIN MPUMALANGA CDBN0000721 UMALANGA TAXI RANK ON MEYIWA MAIN , TURN RIGHT P385, TURN RIGHT N3, LEFT OLD MAIN ROAD, RIGHT ANDERSON
12.11	SAME ROUTE TO ALL UNITS WITHIN MPUMALANGA. LADYSMITH TO DURBAN INBOUND: FROM LYELL STREET TAXI RANK TURN LEFT INTO QUEEN ST INTO N11 AND INTO R103 AND PROCEED ALONG R103 TURN I TURN LEFT INTO PINETOWN OLD MAIN ROAD, TURN INTO CR CROMPTON ROAD BACK INTO N3 PROCEED ALONG N3 INTO O STREET TURN LEFT INTO UMNGENI ROAD AND PROCEED AN TAXI RANK. OUTBOUND: FROM OSBORNE STREET TAXI RANK TURN LEFT INTO FIRST UMNGENI ROAD AND TURN RIGHT INTO LEOPOLD STREET, JO TURN RIGHT INTO N11 TURN INTO LYELL STREET TAXI RANK.	LEFT INTO N3 AND PROCEED ALONG AND OMPTON ROAD AND DROP OFF ALONG OLD DUTCH ROAD TURN INTO ALICE D TURN LEFT INTO OSBORNE STREET AVENUE AND JOIN EPSOME ROAD INTO OIN N3 AND PROCEED ALONG N3 AND
12.12	LADYSMITH TO COLENSO. INBOUND. FROM LYELL STREET TAXI RANK, TURN LEFT INTO QUEEN ST ALONG LYELL STREET, TURN LEFT INTO N11, ALONG N11, INT LEFT INTO R74, PROCEED ALONG R74, TURN LEFT INTO RETI STREET, TURN RIGHT INTO COLENSO TAXI RANK. OUTBOUND. FROM COLENSO TAXI RANK, TURN LEFT INTO VALLEY STREE RIGHT INTO RETIEF STREET, TURN RIGHT INTO PRETORIUS S INTO R103, PROCEED ALONG R103, TURN LEFT INTO N11, INT LYELL STREET TAXI RANK.	TREET, TURN LEFT INTO LYELL STREET, TO R103, PROCEED ALONG R103, TURN EF STREET, TURN LEFT INTO VALLEY ET, TURN RIGHT INTO BELL STREET, TURN STREET, TURN INTO R74, TURN RIGHT



Department: Transport **Province of KwaZulu-Natal**

GAZETTE

LGKZNG64-2017-MAR REGION: ALL

12.13 INBOUND.

FROM LYELL STREET TAXI RANK, TURN LEFT INTO QUEEN STREET, TURN LEFT INTO LYELL STREET, TURN LEFT INTO R103, PROCEED R103 INTO HARDING STREET, TURN LEFT INTO ESTCOURT TAXI RANK.

OUTBOUND.

FROM ESTCOURT TAXI RANK, TURN LEFT INTO ALEXANDRA STREET, TURN LEFT INTO HARDING STREET, INTO R103, PROCEED ALONG R103, TURN LEFT INTO N11, INTO LYELL STREET, ALONG LYELL STREET, AND TURN RIGHT INTO LYELL STREET TAXI RANK.

	transport		GAZETTE
2	Department: Transport Province of KwaZulu-Natal		LGKZNG64-2017- MAR
	Province of Kwazulu-Natai		REGION: ALL
1)	Application Number: APP0086422	2)	Gazette Number: LGKZNG64-2017-MAR
3)	Applicant: TS DUZE ID NO. 5407300535087 Association: POMEROY TAXI ASSOCIATION	4)	Applicant Address: P.O BOX 01 ELANDKRAAL 3017
5)	Existing Licence Holder: MW DUZE ID NO. 5407265235087	6)	Existing Licence Holder Address: P O BOX 91226 ELANDSKRAAL POMEROY KWA-ZULU NATAL 3017
7)	Type of application: DECEASED TRANSFER	8)	Operating Licence Number: LGKZN0203000061
9)	Vehicle Type: MINIBUS	10)	1 X 15 (SEATED) + 0 (STANDING)
	Region: UMZINYATHI		
12.1	POMEROY TO TUGELA FERRY.		
	FROM POMEROY TAXI (SHEPSTONE STREET) TUR TAXI RANK OFF- LOAD & LOAD AND RETURN	RN LEF	FONTO R33 FOLLOW R33 TO TUGELA FERRY
12.3	ALTERNATIVE 1 FROM: POMEROY TAXI RANK (SH FOLLOW R33 TO HELPMEKAAR, FOLLOW R33 TO LEFT INTO VICTORIA STREET (R68), FROM VICTO STREET (R68), FROM KARL LANDMAN STREET FO FOLLOW R621 TO HATTINGSPRUIT, FROM HATTIN DANNHAUSER FOLLOW R621 TO N11 TURN RIGHT NEWCASTLE TURN LEFT ONTO R34 (MEMEL), FOL FOLLOW R34 TO COMELIA (R103), FOLLOW R103 T FOLLOW N3 TO HEIDELBURG, FOLLOW N3 TO JOH M2 OFF- RAMP ONTO SIEMERT ROAD (M31), FROM FROM END STREET OFF RAMP ONTO ANDERSON STREET, FROM NUGGET STREET TURN LEFT INTO COMMISSIONER STREET TURN RIGHT INTO RISSI RIGHT INTO DEVILLERS STREET, FROM DEVILLEF WANDERERS TURN LEFT INTO NOORD STREET . RETURN. POMEROY TO JOHANNESBURG. ALTERNATIVE 2 FROM POMEROY TAXI RANK (SH FOLLOW R33 TO HELPMEKAAR, FOLLOW R33 TO TURN LEFT INTO VICTORIA STREET (R68), FROM ' STREET (R68), FROM KARL LANDMAN STREET FO FOLLOW R621 TO HATTINGSPRUIT, FROM HATTIN DANNHAUSER FOLLOW R621 TO N11, TURN RIGH NEWCASTLE BYPASS FOLLOW N11 TO VOLKSRU TURN LEFT INTO JOUBERT STREET, FROM JOUBE (R543), FROM DAN PIENAAR STREET TURN RIGHT STREET), FROM BOTHA STREET TURN LEFT INTO TURN LEFT INTO AND PIENAAR STREET TURN RIGHT STREET), FROM BOTHA STREET TURN RIGHT STREET), FROM BOTHA STREET TURN LEFT INTO TURN LEFT INTO KROG STREET, FROM KROG STI GREYLINGSTAD, FOLLOW R23 PASS BALFOUR, FO TURN LEFT INTO KROG STREET, FROM KROG STI GREYLINGSTAD, FOLLOW R23 PASS BALFOUR, FO TURN RIGHT ONTO N3 JOHANNESBURG, FOLLOW M2, FROM M2 OFF RAMP ONTO SIEMERT ROAD (N STREET POMEROY TO DUNDEE	WILSON RIA STF DLLOW IGSPRL ONTO LOW R TO VILL HANNES A SIME STREE D COMM K STREE S STRE OHANN EPSTO WILSON VICTOR LLOW F GSPRL T N11, F S (LAINC C ONTO LOMBA REET E DLLOW (N3 TO	A STREET, DUNDEE, FROM WILSON ST TURN REET TURN RIGHT INTO KARL LANDMAN R68, FROM R68 TURN RIGHT INTO R621, JIT FOLLOW R621 TO DANNHAUSER, FROM N11 FOLLOW N11 TO NEWCASTLE, FROM 34 TO MEMEL, FOLLOW R34 TO VREDE, ERS, FROM VILLERS TURN RIGHT ONTO N3, SBURG, FROM N3 TURN LEFT ONTO M2, FROM RT ROAD (M31) FOLLOW INTO END STREET, T, FROM ANDERSON STREET TO NUGGET MISSIONER STREET (R24), FROM ET (M9), FROM RISSIK STREET (M9) TURN ET TURN LEFT INTO WANDERERS, FROM JESBURG RAILWAY STATION TAXI RANK. NE STREET) TURN RIGHT INTO R33 POMEROY, N STREET, DUNDEE, FROM WILSON STREET RA STREET TURN RIGHT INTO KARL LANDMAN R68, FROM R68 TURN RIGHT INTO R621 JIT FOLLOW R621 TO DANNHAUSER, FROM GSNEK STREET), FROM LAINGSNEK STREET REET TURN RIGHT INTO DAN PIENAAR STREET XIT STANDERTON ON R23 FOLLOW R23 PAS R23 TO HEILDELBURG, AT HEILDELBURG JOHANNESBURG, FROM N3 TURN LEFT ONTO
	FROM POMEROY TAXI RANK (SHEPSTONE STREE HELPMEKAAR, FOLLOW R33 TO WILSON STREET, INTO VICTORIA STREET (R68), FROM VICTORIA S AND LOAD AND RETURN.	DUNDE	EE, FROM WILSON STREET (R68) TURN RIGHT

		Department: Transport Province of KwaZulu-Natal		GAZETTE LGKZNG64-2017- MAR REGION: ALL
1)	Applicatio	on Number: APP0086344	2)	Gazette Number: LGKZNG64-2017-MAR
3)	Applicant ID NO. 47	: TF MFENE 02030396086 on: ST WENDOLINS KLAARWATER TAXI	4)	Applicant Address: PO BOX 1759 PINETOWN KWAZULU-NATAL KWA-ZULU NATAL 3600
5)		Licence Holder: NOT APPLICABLE OT APPLICABLE	6)	Existing Licence Holder Address: NOT APPLICABLE
7)	Type of a	pplication: NEW OPERATING LICENCE	8)	Operating Licence Number: LKNKZN0145891
9)	Vehicle T	ype: MINIBUS TAXI	10)	1 X 9-16 (SEATED) + 0 (STANDING)
		URBAN WEST		
12.1	2.1 Frc Old Du Avenue 2.2 Frc right in right in into Wa 2.3 Frc left M1 Market Rank. 2.4 Frc Avenue into (M Road,r and ba	cht Road,turn right into Market Road,right into e Rank No.107 and return. Im St Wendolins Taxi Rank along Klaarwater F to N3 turn left into Old Dutch Road,joining Alice to Russel Street,turn left into Leopold Street,le arwick Avenue Rank No.107 and back to Klaar om St Wendolins Taxi Rank along Klaarwater F turn right into N3,turn left into Old Dutch Road ,turn left into Warwick Place proceed to Taxi R m St Wendolins Taxi Rank to Welbedatch We e joining Savanna Drive,turn right into M1,turn 5)Underwood Road,turn right into Stapleton Ro ight Market Road,right Service Road behind Ei ck to Welbedatch West and St Wendolins Taxi	Service F Road to Kl e street tu ft Market water and Road,Derr I,right Mar Rank No.1 st into De left into H oad,turn r nglish Ma i Rank.	nat Road to Luganda,turn left into Intake road,turn
12.2	3.1 Fro Savani Lane,tu Durbar St Wer	na Drive,turn right into M1 (Higginson Highway urn left into Quality Street,turn left into Balfour I n,turn left into Smith Street,turn right into Warw ndolins Taxi Rank.	st into De /),turn Irft i Road into	rmar Road turn right into Thorntree Avenue joining into South Coast Road (R102)turn left into Barrier Jacobs Road,turn right into M4 proceed to ue Taxi Rank No.107 Warwick Avenue and return to
12.3	From Savani Mcway	na Drive,turn right into M1 (Higginson Highway	/),turn left	It Road turn right into Thorntree Avenue joining into South Coast Road (R102)turn left into Prince er Avenue into Taxi Rank and back to Welbedatch

transport GAZETTE Department: LGKZNG64-2017-Transport MAR Province of KwaZulu-Natal **REGION: ALL** 12.4 APPROVED ROUTES ST WENDOLINS / KLAARWATER TAXI ASSOCIATION ROUTE 1 1. TO PINETOWN 1.1 From Approved Taxi Rank in St Wendolins turn right into M1 (Richmond Road) turn left into Abbot Francis Road, turn right into Hospital Road, left into Marianhill Hospital Taxi Rank and back into Hospital Road, turn left into Abbot Francis Road, turn left into M1 (Richmond Road) turn left into Westmead Road, turn right into Circuit Road, turn right into Clark Road, turn right into Alexander Road, turn left into M1 (Richmond Road) becoming Old Main Road, turn right into Anderson Road straight into Anderson Taxi Rank and back to St Wendolins Taxi Rank. 1.2 From St Wendolins Taxi Rank along Klaarwater road to Klaarwater, turn right into Intake Road, turn left into M1 (Richmond Road), turn left into Abbot Francis Road, turn right into Hospital Road, left into Marianhill Hospital Taxi Rank and back into Hospital Road, turn left into Abbot Francis Road, turn left into M1 (Richmond Road) turn left into Westmead Road, turn right into Circuit Road, turn right into Clark Road, turn right into Alexander Road, turn left into M1 (Richmond Road) becoming Old Main Road, turn right into Anderson Road straight into Anderson Taxi Rank and back to Klaarwater Taxi Rank and St Wendolins Taxi Rank 1.3 From St Wendolins Taxi Rank into Klaarwater Road, right into Dermat Road to Luganda, turn left into Intake Road, turn left into M1 (Richmond Road), turn left into Abbot Francis Road, turn right into Hospital Road, left into Marianhill Hospital Taxi Rank and back into Hospital Road, turn left into Abbot Francis Road, turn left into M1 (Richmond Road) turn left into Westmead Road, turn right into Circuit Road, turn right into Clark Road, turn right into Alexander Road, turn left into M1 (Richmond Road) becoming Old Main Road, turn right into Anderson Road straight into Anderson Taxi Rank and back into Lugand Taxi Rank Klaarwater Taxi Rank and St Wendolins Taxi Rank 1.4 From St Wendolins Taxi Rank to Weldedatch West into Dermat Road turn right to Thorntree Avenue joining Savanna Drive, turn left into M1 (Richmond Road) turn left into Abbot Francis Road, turn right into Hospital Road, left into Marianhill Hospital Taxi Rank and back into Hospital Road, turn left into Abbot Francis Road, turn left into M1 (Richmond Road) turn left into Westmead Road, turn right into Circuit Road, turn right into Clark Road, turn right into Alexander Road, turn left into M1 (Richmond Road) becoming Old Main Road, turn right into Anderson

Road straight into Anderson Taxi Rank and back into Welbedatch West Taxi Rank and St Wendolins Taxi Rank

		transport Department: Transport Province of KwaZulu-Natal			GAZETTE LGKZNG64-2017- MAR REGION: ALL
1) A	pplication I	Number: APP0086387	2)	Gazette Number: LG	KZNG64-2017-MAR
Í II	pplicant: T D NO. 68080 Association:		4)	Applicant Address: PO BOX 713 EMPANGENI	
		ence Holder: NOT APPLICABLE APPLICABLE	6)	3880 Existing Licence Hol NOT APPLICABLE	der Address:
7) Т	ype of appl	ication: NEW OPERATING LICENCE	8)	Operating Licence N	umber: LKNKZN0145810
9) V	ehicle Type	: MINIBUS	10)	1 X 15 (SEATED) + 0	(STANDING)
11) Region: UTHUNGULU					
12.1		WELEZANE TO EMPANGENI & EMPANGEN		-	Rank B and return or
	right into C Commerci Street turr Commerci Ukhula Str Ngweleza to gemin F	Tanner Road and turn right then turn left into DId Main Road turn right Oxland Road to Maxw al Road and turn right then left into Union Stree right into Biyela Street and left into Maxwell s al Road or turn left from Ngwelezane into Wes reet or turn right into Main Road R34 (Eshowe ne Road turn left into Dunford Road and turn le Road turn left to Dunford Road and turn right into Swart turn right into Dunn Road and left or right	vell Ro et to N treet a stern b Road) eft into nto Pre	ad and turn left into Lot IPA (War Memmorial Ho nd turn left into Smith S y pass Mr 166 (Melmoth and turn left into Maxw gemin Road and left int sident Swart and left int	63 or proceed to ospital) and left into Ukhula treet and right to n Road) and proceed to rell street and return or from to Sigma Crescent proceed
12.2		ZANE TO KWADLANGEZWA relezane into Ngwelezane Road turn right into	(Old N	3) R102 turn right into l	Jniversity Park and return.
12.3				t turn left into Bullion	
12.4	From Ngw	ZANE TO NDABAYAKHE relezane into Ngwelezane Road turn right into zane Hospital.	(Old N	2) R102 turn right into [01557 and return or proceed
12.5	From Ngw	ZANE TO NQUTSHINI relezane into Ngwelezane into Thanduyise Driv suthu Highway turn right).	ve or N	langosuthu Highway tu	rn left into D1557 and return
12.6	ROUTE 6 NGWELE	ZANE TO MATSHANA			
	From Ngw	elezane into Amangwe Highway proceed to D	880 ar	nd return or turn left into	Madlebe Road and return.

		transport Department: Transport Province of KwaZulu-Natal		GAZETTE LGKZNG64-2017- MAR REGION: ALL
1)	Application I	Number: APP0086411	2)	Gazette Number: LGKZNG64-2017-MAR
3)	Applicant: N ID NO. 54110 Association: ASSOCIATIC	080800083 KWANDENGEZI TAXI OWNERS	4)	Applicant Address: P.O BOX 1441 PINETOWN PINETOWN KWA-ZULU NATAL 3610
5)	Existing Lice ID NO. NOT	ence Holder: NOT APPLICABLE APPLICABLE	6)	Existing Licence Holder Address: NOT APPLICABLE
7)	Type of appl	ication: NEW OPERATING LICENCE	8)	Operating Licence Number: LKNKZN018770
9)	Vehicle Type	: MINIBUS TAXI	10)	1 X 9-16 (SEATED) + 0 (STANDING)
11)	Region: DUF	RBAN WEST		
	Westme Main Ro Pinetow along th 1.2 Kwano Rank in Road, tr Road, ti into She the And Road, C return to route in	the M1, proceed into and along Richmond ead and back into Richmond Road, into and oad, turn right into Anderson Street Taxi Ra yn, and return to Kwandengezi Taxi Rank g he same route in the opposite direction. dengezi to New Germany and return: From Tom-Tom Road, right into and along Old F urn left into the M1, proceed into and along tho and along Old Main Road, into Crompto epstone Road (M32), into Eston Road and lerson Street Taxi Rank along Crompton St Glenugie Road, Old Main Road into Anders the opposite direction.	d along O ank in enerally Kwanden Richmond Richmon on Street, proceed to reet, Laut on Street	ld gezi Taxi d b h
12.2	2.1 From I along C Highwa Road, ii Warwic and pro ngezi T opposit 2.2 From I along C left into on-ramp the Wes Street, i Pine St and pro ngezi T	DENGEZI TO DURBAN AND RETURN. Kwandengezi Taxi Rank in Tom-Tom Road Old Main Road, into the M1 which bebomces y in an Easterly direction and proceed into nto South Coast Road, into M7, into Umbild k Avenue, into Alice Street, left into Leopold ceed to Cannongate Taxi Rank, and return axi Rank generally along the same rooute i e direction. Kwandengezi Taxi Rank in Tom-Tom Road Old Richmond Road (MR518 which become M1, proceed into and along Richmond Road p to the N3, turn right onto the N3 and proc stern Freeway (East) into Old Dutch Road, into Soldiers' Way, right into Queen Street, reet, into Russel Street, left into Leopold St icceed to Cannongate Taxi Rank, and return axi Rank generally along the same route in e direction.	s Higginso Grimsby D Road, in d Street to Kwano n the , right into s MR468) ad to the eed along into Alice into reet to Kwano	on to de- o and o, turn

			transport Department: Transport Province of KwaZulu-Natal			GAZETTE LGKZNG64-2017- MAR REGION: ALL
1)	Ар	plication N	Number: APP0086431	2)	Gazette Number: LG	KZNG64-2017-MAR
3)	ΙD	NO . 61091	A MASOKA 35372087 WILLOWFONTEIN TAXI ASSOCIATION	4)	Applicant Address: 16 BARKER ROAD PRESTBURY PIETERMARITZBURG KWA-ZULU NATAL 3201	G
5)			nce Holder: NOT APPLICABLE APPLICABLE	6)	Existing Licence Ho NOT APPLICABLE	lder Address:
7)	Ту	pe of appli	cation: NEW OPERATING LICENCE	8)	Operating Licence N	umber: LKNKZN0130049
9)	Ve	hicle Type	: MINIBUS TAXI	10)	1 X 9-16 (SEATED) +	0 (STANDING)
11)	Re	gion: UMO	GUNGUNDLOVU			
12.1 ROUTE 1 KHUZWAYO INBOUND: From(origin): Willowfontein Taxi Terminus- Willowfontein/Z356(KPE0061) To(destination): Slatter Street Taxi Terminal (KPC0023) To(destination): Slatter Street Taxi Terminal (KPC0023) Route: Willowfontein,Z248,Z290 return Z290,Z248,Willowfontein F.J.Sithole,Sutherland, Moses Mabhida(Edendale)Langalibalele(Longmarket) Retief,Pietermaritz,Slatter OUTBOUND: From(origin): Slatter Street Taxi Terminal(KPC0023) To(destination): Willowfontein Taxi Terminus-Willowfontein/Z356(KPE0061) Route: Pietermaritz,Pine,Moses Mabhida(Edendale) Sutherland,F.J.Sithole,Willowfontein ALTERNATIVE ROUTING: OUTBOUND A: Pietermaritz,West Street Bus/Taxi Station,West,Jabu Ndlovu(Loop)Moses Mabhida (Edendale),Sunderland,F.J.Sithole,Willowfontein B: Pietermaritz,West Street Bus/Taxi Station,West,Jabu Ndlovu(Loop)Moses Mabhida (Edendale),Sunderland,F.J.Sithole,Willowfontein C: Pietermaritz,West Street Bus/Taxi Station,West,Prince Alfred,Campdrift,Moses Mabhida(Edendale) Sutherland,F.J.Sithole,Willowfontein C: Pietermaritz,West Street Bus/Taxi Station,west,Prince Alfred,Campdrift,Moses Mabhida(Edendale) Sutherland,F.J.Sithole,Willowfontein C: Pietermaritz,West Street Bus/Taxi Station,west,Prince Alfred,Campdrift,Moses Mabhida(Edendale) Sutherland,F.J.Sithole,Willowfontein RESTRICTIONS: Along Willowfontein Road and F.J.Sithole Road(fromN10 to Sutherland Road),only off-loading of passengers permitted. The loading of passengers along this section of the route is not permitted SPECIAL CONDITIONS: None DISPUTES AGAINST WILLOWFONTEIN TAXI ASSOCIATION					bhida(Edendale)	

		transport Department: Transport Province of KwaZulu-Natal		GAZETTE LGKZNG64-2017- MAR REGION: ALL
12.2	To(destina Route: Wil N48,V Mose OUTBOUI From(origi (H To(destina Route: Pie Suthe ALTERNA OUTBOUI A: Pieterm (Edendale B:Pieterm Willowfont C: Pieterm Sutherland RESTRIC Along Will	n):Willowfontein Taxi Terminu ation):Slatter Street Taxi Termi (KPC0023) lowfontein,N48,Unnamed Roa Villowfontein,F.J.Sithole.Suthe s Mabhida(Edendale),Langalit ND: n): Slatter Street Taxi Termina (PC0023) ation):Wllowfontein Taxi Termi eteritz,Pine,Moses Mabhida(Ed rlans,F.J.Sithole,Willwofontein TIVE ROUTING: ND aaritz,West Street Bus/Taxi Stat ein aaritz,West Street Bus/Taxi Stat ein aaritz,West Street Bus/Taxi Stat ein J,Sutherland,F.J.Sithole,Willow ariz,West Street Bus/Taxi Stat ein aaritz,West Street Bus/Taxi Stat ein Iaritz,West Street Bus/Taxi Stat ein IoNS: owfontein Road and F.J.Sithole	ad,Unnamed Road palele,Retief,Pietermaritz Slatter al nus-Willowfontein/Z356(KPE0061) dendale, n ation,West,Jabu Ndlovu(Loop)Mos wfontein ion,West Burger,Moses Mabhida(I ation,West Prince Alfred,Campsdri	ses Mabhida Edendale Sutherland,F.J.Sithole ift,Moses Mabhida(Edendale) Road),only off-loading of passengers is
	NONE	CONDITIONS: S AGAINST WILLOWFONTEI	N TAXI ASSOCIATION	
12.3	ROUTE 3 PHUPHA INBOUND From (orig To: (destir Route: Wii (Edendale OUTBOUI From(origi To(destina Route: Pie ALTERNA OUTBOUI A: Piterma (Edendale B: Pieterm (Edendale C: Pieterm Sutherland	in): Willowfontein Taxi Termin hation):Slatter Street Taxi Terr lowfontein,Z211 return Z211,),Langalibalele(Longmakert),F ND: n): Slatter Street Taxi Termina tion): Willowfontein Taxi Rank termaritz,Pine,Moses Mabhid TIVE ROUTING: ND writz,West Street Bus/Taxi Stat),Sutherland,F.J.Sithole,Willow haritz,West Street Bus/Taxi Stat),Sutherland,F.J.Sithole,Willow haritz,West Street Bus/Taxi Stat),Sutherland,F.J.Sithole,Willow	Willowfontein,F.J.Sithole,Sutherlan Retief,Pietermaritz,Slatter al (KPC0023) K Terminus-Willowfontein/Z356(KP a(Edendale),Sutherland,F.J.Sithol ion,West,Jabu Ndlovu(Loop),Mose wfontein ation,West,Burger,Moses Mabhida	2E0061) e,Willowfontein es Mabhida a
	passenger SPECIAL NONE	wfontein Road and F.J.Sithol	passengers along this section of th	o Sutherland Road),only off-loading of ne route is not permitted.

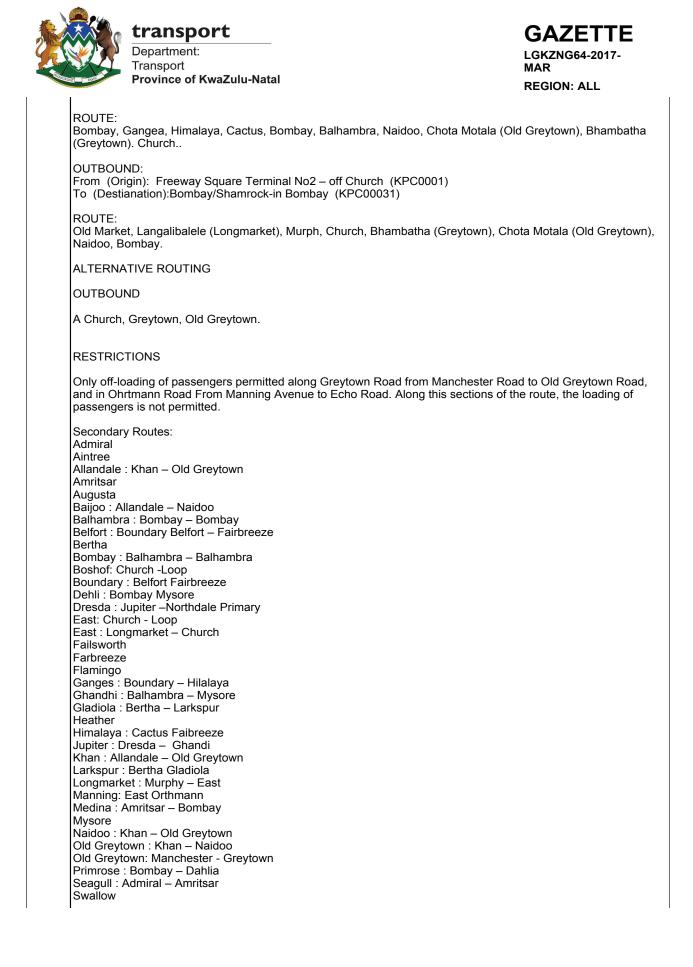
		transport Department: Transport Province of KwaZulu-Natal		GAZETTE LGKZNG64-2017- MAR REGION: ALL
12.4	To(dstinati Route: Z356,Z37 ⁻ (Longmark OUTBOUN From(origi	n): Willowfontein Taxi Terminus-Willowfo on):Slatter Street Taxi Terminal(KPC002 ,Z381,V359,Z356,Willowfontein,F.J.Sithe et),Retief,Pietermaritz,Slatter ID: n): Slatter Street taxi Terminal(KPC0023	3) ble,Sutherland,Moses Mabhida(Ed	lendale),Langalibalele
	Route: Pie ALTERNA OUTBOUI A: Pieterm (Edendale B:Pieteran (Edendale C: Pieterm Sutherland	aritz,West,StreetBus/TaxiStation,West,Ja),Sutherland,F.J.Sithole Willowfontein hritz,West Street Bus/TaxiStation,West B),Sutherland,F.J.Sithole,Willowfontein aritz,West Street Bus/Taxi Station,West, I,F.J.Sithole,Willowfontein	le),Sunderlanḋ,F.J.Sithole,Willowfo abu Ndlovu(Loop)Moses Mabhida urger,Moses Mabhida	
	permitted. SPECIAL NONE DISPUTES	TONS: pwfontein Road and F.J.Sithole Road(fro The loading of passengers along this sec CONDITIONS: & AGAINST WILLOWFONTEIN TAXI AS	tion of the route is not permitted.	off-loading ofpassengers is
12.5	To(destina (Edendale OUTBOUN From(origi Route: Pie ALTERNA OUTBOUN A. Pieterm (Edendale C: Pieterma (Edendale C: Pieterm Sutherland RESTRIC Along Will permitted. SPECIAL NONE	n): Willowfontein Taxi Terminus Willowfo tion): Willowfontein,N48,Z255,Z248,Willo),Langalibalele(Longmarket,Retief,Pieter ID n): Slatter Street Taxi terminal(KPC0023 termaritz,Pine,Moses Mabhida(Edendale TIVE ROUTING: ID aritz,West Street Bus/Taxi Station,West, Sunderland,F.J.Sithole,Willowfontein,Z2 aritz,west Street Bus/Taxi Station,West D,Sutherland,F.J.Sithole,Willowfontein,Z3 aritz,west Street Bus/Taxi Station,West, J,Sutherland,F.J.Sithole,Willowfontein,Z3 aritz,west Street Bus/Taxi Station,West, J,Sutherland,F.J.Sithole,Willowfontein,Z3	wfontein,F.J.Sithole,Sunderland,M maritz,Slatter)) Sutherland,F.J.Sithole,Willowfont Jabu Ndlovu,West,Jabu Ndlovu(Lc 48,Z272,Z255,N48,Willowfontein Burger,Moses Mabhida 248,Z272,Z255,N48,Willowfontein Prince Alfred,Campsdrift,Moses Ma mN10 to Sutherland Road) only of ion of the route is not permitted	tein oop),Moses Mabhida abhida(Edendale)

		transport Department: Transport Province of KwaZulu-Natal		GAZETTE LGKZNG64-2017- MAR REGION: ALL
12.6	ROUTE 00 CONDITIO) DNS/RESTRICTIONS		
	1.Passeng Bus Stops		set down only at designated Taxi Rank or T	Faxi Stop, which shall exclude
		ranking on private property is the Board before issue open	not permitted without permission of the Lar ating license.	ndlord, a copy of which must be
	88 (2) (B)		nent with other operators on a common rou up or setting down of passengers on such the Board.	
			et, only the taxis that can be accommodate nold elsewhere at designated holding areas	
		rmits or letters of authority muns and cities.	ust be produced in respect of all ranks in mu	unicipal arrears, in particular
	allocated i has cause	n good faith and that such rou d conflict due to it having bee	of a route is subject to the condition that it h ite will be invalid should it transpire that the n approved based on incorrect or false info ce the operating license must be returned to	route or portion thereof will, or mation supplied to the Board
	7.The veh	icle must be covered by moto	r vehicle insurance as well as personal liabi	lity insurance.

	transport Department: Transport Province of KwaZulu-Natal		GAZETTE LGKZNG64-2017- MAR REGION: ALL
1)	Application Number: APP0086441	2)	Gazette Number: LGKZNG64-2017-MAR
3)	Applicant: SANJAY H RAMKLOWAN ID NO. 6505205151089 Association: NORTHERN SUBURBS TAXI ASSOCIATION	4)	Applicant Address: 70 INNES AVENUE PMBURG 3201
5)	Existing Licence Holder: NOT APPLICABLE ID NO. NOT APPLICABLE	6)	Existing Licence Holder Address: NOT APPLICABLE
7)	Type of application: NEW OPERATING LICENCE	8)	Operating Licence Number: LKNKZN0122278
9)	Vehicle Type: MINIBUS TAXI	10)	1 X 9-16 (SEATED) + 0 (STANDING)
11)	Region: UMGUNGUNDLOVU		

		transport Department: Transport Province of KwaZulu-Natal	GAZETTE LGKZNG64-2017- MAR REGION: ALL
12.1	1. NORTH	IDALE NO.1 - DUNVERIA	
		gin): Bombay / Regina Terminus – in Bombay (KPR0004) ation): Freedom Square Terminal No- Church (KPC0001)	
	ROUTE: Bombay, F	Regina, Springvale, Bombay, Chota Motala (Old Greytown), Bhambahtha	(Greytown), Church.
	OUTBOUN	ND	
		gin): Freedom Square Terminal No. off Church KPC0001) iation): Bombay / Regina Terminus – in Bombay (KPC0001)	
	ROUTE: Old Marke	t, Langalibalele (Longmarket), Murphy, Church, Bombay, Springvale, Reg	ina, Bombay.
	ALTERNA	TIVE ROUTING	
	OUTBOUN	ND	
	A Church,	Greytown, Old Greytown, Bombay, Springvale, Regina, Bombay.	
	RESTRIC	TIONS	
	and in Orh	ading of passengers permitted along Greytown Road from Manchester Ro Irtmann Road from Manning Avenue to Echo Road. Along thissection of th 's is not permitted.	
	Secondary	/ Routes:	
	Amod : Ka Arthur Baijoo : All Bombay : I Boshoff : C Butterfly Deccan : D Dehli East : Chu Failsworth Ginger : O Karachi Khan : Alla Kitty Boyd Longmarka Loop: Bosl Mancheste Manning : Mattison Naidoo : K Ohrthmani Ottos Bluff Pastoral : I Rosedale Royston : I Sirkhod : K	: Khan – Old Greytown arachi – Old Greytown Iandale – Naidoo Bombay/Regina Terminus – Springvale Church – Loop Dehli – Old Greytown Irch – Loop Id Greytown – Manchester andale _ Old Greytown et : East – Murphy hop -East	

	transport Department: Transport Province of KwaZulu-Natal	GAZETTE LGKZNG64-2017- MAR REGION: ALL
12.2	2.NORTHDALE N0.2 –BOMBAY	
	INBOUND From (Origin): Ghandi/ Madurai-in Madurai (KPR0024) To (Destination): Freedom Square Terminal No2 –off Church (KP0001)	
	ROUTE: Ghandi, Bombay, Chota Motala (Old Greytown), Bhambatha (Greytown), Church.	
	OUTBOUND	
	From (Origin): Freedom Square Terminal No 2- off Church (KPC0001) To (Destination): Ghandi/Madurai-in Madurai (KPR0024)	
	A Church, greytown,Old Greytown, Bombay, Ghandi.	
	RESTRICTIONS	
	Only off-loading of passengers permitted along Greytown Road from Manchester Roa and in Ohrtmann Road from Manning Avenue to Echo Road. Along this section of the passengers is not permitted.	
	Secondary Routes: Bangalore : Bombay – Jaipur Bombay : Ghandi – Sharjah Boshop: Church -Loop Brandaw : Bombay – Lotus Cassinjee Chetty : Bombay – Nullah East : Church -Loop East : Longmarket – Church Failsworth Gaysingh Ghandi : Longmarket – Sharjah Hardev Jaipur Jewirial : Bombay – Veerrappa Jhansi Jinnah : Sharjah –Sono Krishnan : Nulliah – Lotus Lahore : Bombay – Mursore Longmarket : Murphy – East Lotus : Bombay – Hardev Manning: East - Orthmann Mysore : Lahore – Old Greytown Nulliah : Chetty – Krishnan Old Greytown : Bombay – Mysore Old Greytown: Manchester –New Greytown Sarojini: Bombay – Ghandi Sharjah : Bombay – Ghandi Sharjah : Bombay – Ghandi	
12.3	3 NORTHDALE N03 – BALHAMBRA WAY	
	INBOUND From (Origin): Bombay/Shamrock –in Bombay (KPC0001) To (Destination): Freedom Square Terminal No2 –off Church (KPC0001)	





transportDepartment:

Department: Transport **Province of KwaZulu-Natal**

GAZETTE

LGKZNG64-2017-MAR REGION: ALL

		transport Department: Transport Province of KwaZulu-Natal	I	GAZETTE LGKZNG64-2017- MAR REGION: ALL
12.4	4. NORT	HDALE N0.4 – OLYMPIA WA`	Y	NEGION. ALL
	INBOUNE)		
			dale Primary School (KPR0017) minal No2—off Church (KPC0001)	
	ROUTE:			
	Regina, C)lympia, Deccan, Balhambra, I	Naidoo, Chota Motala (Old Greytowr	n), Bhambatha (Greytown), Church.
		igin): Freedom Square Termin	al No2 –off Church(KPC0001) Iorthdale Primary School(KPR0001	7)
			, Murphy, Church, Bhambatha (Grey Regina, Reservoir, return Regina.	town), Chota Motala (Old Greytown),
	ALTERNA	ATIVE ROUTING		
	ОИТВОИ	ND		
	A Church,	, New Greytown, Old Greytowr	n.	
	RESTRIC	TIONS		
	and in Oh	oading of passengers permitte rtman Road from manning Ave rs is not permitted.	ed along Greytown Road from Manch enue to Echo Road. Along this sectio	nester Road to Old Greytown Road, on of the route, the loading of
	Baijoo : A Boshop: C Cora : De Daphine Deccan : - Dresda : I East: Chu East : Lor Failsworth Judith Khan : Lo Old Greyt Manning: Longmark Lornelia Maining: E Marion Martha : M	: Khan – Old Greytown Ilandale – Naidoo Church Loop ccan _ Lornelia Judith – Olympia Marion Olympia irch _Loop ngmarket _ Church n ngmarket _ Church own: Manchester –New Greyte East - Orthmann ket : Murphy – East East Orthmann Minerva – Minerva old Greytown Tulshi	own	
12.5	Nerina Old Greyt Old Greyt	khan – old Greytown own : Khan – Balhambra own: Manchester – New Greyt Resevior – Knoll	town	
12.5	5. NORTH	HDALE NO.5 – NEWHOLME V	NAY	



Department: Transport **Province of KwaZulu-Natal** GAZETTE

LGKZNG64-2017-MAR REGION: ALL

INBOUND From (Origin): Mars/Pluto (KPR0016) To (Destination): Freedom Square Terminal No2 –off Church (KPC0001)

ROUTE:

Mars, Bombay, Newholme, Balhambra, Naidoo, Chota Motala (Old Greytown), Church.

OUTBOUND:

From (Origin): Freedom Square Terminal No2 – off Church (KPC0001) To (Destination): Mars/Pluto (KPX0016)

ROUTE:

Old Market, Langalibalele (Longmarket), Murph, Church, Bhambatha (Greytown), Chota Motala (Old Greytown), Nadioo, Balhambra, Newholme, Bombat, Bombay, Mars.

ALTERNATIVE ROUTINGS

OUTBOUND:

A Church, Greytown, Old Greytown.

RESTRICTIONS

Only off-loading of passengers permitted along Greytown Road from Mancherster Road to Old Greytown Road, and in Ohrtmann Road from Manning Avenue to Echo Road. Along this section of the route, the loading of passengers is not permitted.

Secondary Routes: Allandale ; Khan –Old Greytown Pluto : Mars – Taurus Baijoo : Allandale : Naidoo Bangalore : Balbambra - Stella Berea : Balhambra – Stella Bombay : Kingston – Newholme Boshof: Church - Loop Cyprus Deccan : Helena - Kingston East: Church -Loop East : Longmarket : Church Failworth Firwood : Cresta - Silver Helena : Deccan Silver Kanpur Khan : Allandale - Old Greytown Kingston Old Greytown: Manchester - Loop Maining: East -Orthmann Longmarket : Murphy - East Lucia : Martha – Bombay Lucknow Magpie Maining: East -Orthmann Mars Martha : Lucia - Tulshi Nusfairo Minerva: Martha - Martha Mysore : Old Greytown – Tulshi Naidoo : Khan – Old Greytown Newholme : Bombay Silver Old Greytown : Khan - Naidoo Old Geytown: Manchester - New Greytown Pansy Regina : Magpie - Mars





This gazette is also available free online at www.gpwonline.co.za

		transport Department: Transport Province of KwaZulu-N	GAZ LGKZNG MAR REGION:	
12.6	INBOUNE From (Or To (Destir ROUTE: OUTBOU To (Destir ROUTE: (Greytow ALTRNAT OUTBOU A Church, RESTRIC Only off-lc and in Oh passenge Special Re Agnes Akbar Allandale Aurora Baijoo : Al Boshop: C East: Chu East : Lon Failsworth Firwood : Khan : All Longmark Mainning: Maittison : Naidoo: K	Province of KwaZulu-N DALE NO.6 – KHAN ROA igin): Regina / Springvale lation): Freedom Square Te Regina, Khan, Chota M ND: Freedom Square Te lation): Mars/Pluto (KPR(Old Market, Langali n), Chota Motala (Old Gre IVE ROUTINGS ND: New Greytown, Road, Ol TIONS vading of passengers perm rtmann Road from Mannin rs is not permitted. butes: : Khan – Old Greytown Church – Loop rch –Loop gmarket – Church	 REGION: 001) a (Greytown), Church 001) urch, Bhambatha	reytown Road,

		transport Department: Transport Province of KwaZulu-Natal		GAZETTE LGKZNG64-2017- MAR REGION: ALL
1)	Application N	lumber: APP0086447	2)	Gazette Number: LGKZNG64-2017-MAR
3)	Applicant: R ID NO. 34031 Association:	NGCONGO 50288085 M.N.R (UMLAZI WEST) TAXI ASSOCIATION	4)	Applicant Address: L 884 UMLAZI UMLAZI, DURBAN KWAZULU-NATAL
5)	Existing Lice ID NO. NOT A	nce Holder: NOT APPLICABLE APPLICABLE	6)	4066 Existing Licence Holder Address: NOT APPLICABLE
7)	Type of appli	cation: NEW OPERATING LICENCE	8)	Operating Licence Number: LKNKZN018487
9)	Vehicle Type	: MINIBUS	10)	1 X 15 (SEATED) + 0 (STANDING)
11)	Region: NINC	GIZMU 2		
12.1	FROM CO LEFT INTO HIGHWAY OFF LOAD	D ROAD 804 INTO ZIHLAHLA ROAD RIGHT AND PROCEED TO CORNER OF ROAD 12	ROAD INTO I 02 AN	(UMLAZI STATION) ALONG NGQWELE ROAD
12.2	FROM TH TURN LEF MANGOSI TO MSHIY	T INTO MANGOSUTHU HIGHWAY AND PRO	ZI RO. OCEE D ANE	AD (UMLAZI STATION) ALONG UKHOZI ROAD D TO CORNER OF ROAD NO 1202 AND D LOADTURN LEFT INTO THE ROAD LEADING
12.3	FROM TH RIGHT IN INTO ROA AND LOAI REUNION	TO MANGOSUTHU HIGHWAY LEFT INTO JO ND NO 1103 RIGHT INTO MANGOSUTHU HIO D TURN RIGHT INTO VENI YENI ROAD INTO	ZI RO, DSAIH GHWA D ROA ND RE	AZI STATION - EZIMBUZINI AD (UMLAZI STATION) ALONG NGQWELE ROAD DLAMINI ROAD, INTO ROAD NO 1102 LEFT Y AND PROCEED TO EZINDONGENI OFF LOAD D NO 12 INTO OLD SOUTH COAST ROAD TO TURN ALONG OLD SOUTH COAST ROAD INTO
12.4	RANK) FROM TH RIGHT INT LEFT INT SIQANDU RIGHT INT PROCEEL	E CORNER OF NGWELE ROAD AND UKHO TO MANGOSUTHU HIGHWAY LEFT INTO JO D ROAD NO 108075 AND RETURN LEFT TO ROAD AND RETURN ALONG SINQANDU IN TO ROAD NO 1002 LEFT INTO ROAD 1103 F	ZI RO, DSIAH MPE\ NTO S RIGHT	AZI STATION - DURBAN (PINE STREET TAXI AD (UMLAZI STATION) ALONG UKHOZI ROAD DLAMINI ROAD RIGHT INTO MPEVU ROAD /U ROAD LEFT INTO SOQALABA AVENUE INTO OQALABA AVENUE RIGHT INTO MPEVU ROAD INTO MANGOSUTHU HIGHWAY AND INTO THE M4 RIGHT INTO WEST STREET,
12.5	TAXI RAN FROM TH LEFT INTO INTO MOO	K) E CORNER OF NGWELE ROAD AND UKHO D ROAD NO 1204 AND PROCEED TO EZIND	ZI RO ONGI EET F	AZI STATION - DURBAN (UNIVERSITY AVENUE AD (UMLAZI STATION) ALONG NGQWELE ROAD ENI OFFLOAD AND LOAD TURN INTO M4 LEFT RIGHT INTO GREY STREET, PINE STREET, O , UNIVERSITY AVENUE TAXI RANK

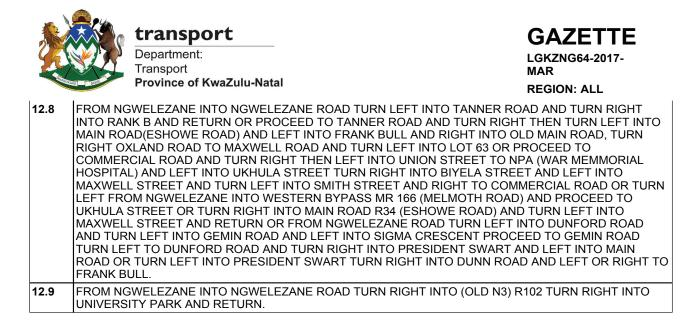
	transport Department: Transport Province of KwaZulu-Natal	GAZETTE LGKZNG64-2017- MAR REGION: ALL
12.6	FROM THE CORNER OF NGWELE ROAD LEFT INTO MANGOSUTHU HIGHWAY RI 1204 AND PROCEED TO EZINDONGENI M4 INTO WEST STREET RIGHT INTO TO	KHOZI ROAD UMLAZI STATION – DURBAN(ALTERNATIVE) AND UKHOZI ROAD (UMLAZI STATION) ALONG NGQWELE ROAD GHTR INTO ROAD 1403, INTO ROAD 1203, RIGHT INTO ROAD NO OFF LOAD AND LOAD LEFT INTO MANGOSUTHU HIGHWAY INTO POINT ROAD, RIGHT INTO BAY TERRACE, RIGHT INTO TREET TO PINE STREET OR UNIVERSITY AVENUE TAXI RANK,
12.7	FROM THE CORNER OF NGWELE ROAD LEFT INTO MANGOSUTHU HIGHWAY, R LEFT INTO PHILA NDWANDWE ROAD, L EZINDONGENI OFF LOAD AND LOAD, LI FREEWAY) LEFT INTO EDWIN SWALES DRIVE, INTO UMBILO ROAD, GALE STRI TO DALTON TAXI RANK ALTERNATIVEL	KHOZI ROAD UMLAZI STATION - DALTON ROAD TAXI RANK AND UKHOZI ROAD (UMLAZI STATION) ALONG NGQWELE ROAD GHT INOT ROAD 1204, LEFT INTO ROAD 1203, INTO ROAD 1403, EFT INTO MANGOSUTHU HIGHWAY AND PROCEED TO EFT INTO MANGOSUTHU HIGHWAY INTO M4(SOUTHERN OFF RAMP, INTO SOUTH COAST ROAD INTO EDWINSWALES VC EET, MOORE ROAD, RIGHT INTO SYNEY ROAD/WILLIAMS ROAD Y SOUTH COAST ROAD, WISLEY ROAD, MAYDON ROAD, LEFT AD/SYDNEY ROAD TO DALTON TAXI RANK,LOAD AND RETURN IN
12.8	FROM THE CORNER OF NGWELE ROAD INTO ROAD 1103, RIGHT INTO SIMELAN PROCEED TO UMLAZI CC RETURN ALO SIMELANE ROAD, RIGHT INTO ROAD NO PROCEED TO EZINDONGENI OFF LOAD SOUTH COAST ROAD, LEFT INTO PEND	KHOZI ROAD UMLAZI STATION - CLAIRWOOD AND UKHOZI ROAD (UMLAZI STATION) ALONG NGQWELE ROAD E ROAD INTO MUGABE ROAD, RIGHT INTO SOUTH SPINAL ROAD NG SOUTH SPINAL ROAD, LEFT INTO MUGABE ROAD INTO D 1103, LEFT INTO ROAD NO 1103, LEFT INTO ROAD 1204 AND AND LOAD. INTO MANGOSUTHU HIGHWAY, LEFT INTO OLD LEBURY ROAD, RIGHT INTO LEICHESTER ROAD, LEFT INTO 0 MONCLAIR ROAD, RIGHT INTO WOOD ROAD, INTO ROLAND
12.9	FROM THE CORNER OF NGWELE ROAD INTO ROAD 1103, RIGHT INTO MABHUD/ ROAD AND RETURN ALONG MAPHUTH/ ROAD AND RETURN ALONG NAPHUTH/ 1103, LEFT INTO ROAD NO 1204 AND PF MANGOSUTHU HIGHWAY, OLD SOUTH ROAD AND RETURN ALONG SOUTH CO UMLAZI, RETURN IN REVERSE	KHOZI ROAD UMLAZI STATION - SOUTH COAST ROAD AND UKHOZI ROAD (UMLAZI STATION) ALONG NGQWELE ROAD ROAD, LEFT INTO MQANGALA ROAD, RIGHT INTO MAPHUTHA ROAD, LEFT INTO MQANGALA ROAD, RIGHT INTO MAPHUTHA ROAD, RIGHT INTO MABHUDA ROAD, RIGHT INTO ROAD NO ROCEED TO EZINDONGENI OFFLOAD AND LOAD INTO COAST ROAD, SOUTH COAST ROAD, RIGHT INTO SIRDAR ROAD AST ROAD, RIGHT INTO MANGOSUTHU HIGHWAY TO SENGERS WITHIN THE MONTCLAIR AREA FROM ENTERING SOUTH COAST ROAD.
12.10	FROM THE CORNER OF NGWELE ROAD LEFT INTO MANGOSUTHU HIGHWAY,LE INTO SOLOMON MAHLANGU ROAD, LEF M4(SOUTHERN FREEWAY), HIMALAYS (LEFT INTO TARA ROAD, INTO GRAY'S II ROAD, LEFT INTO LIGHT HOUSE ROAD, COAST ROAD, LEFT INTO SOUTH COAS TO THE STARING POINT AS PER FORW	IKHOZI ROAD UMLAZI STATION - BLUFF AND UKHOZI ROAD (UMLAZI STATION) ALONG NGQWELE ROAD FT INTO ROAD NO 403 RIGHT INTO VENI YENI ROAD, RIGHT T INTO MANGOSUTHU HIGHWAY, MANGOSUTHU HIGHWAY OFF RAMP INTO SERVICES ROAD RIGHT INTO DURANTA ROAD, IN ROAD AND PROCEED RIGHT INTO TARA ROAD INTO WESLEY LEFT INTO BLUFF ROAD (M16), AND PROCEED TO SOUTH T ROAD RIGHT INTO MANGOSUTHU HIGHWAY AND PROCEED ARD ROUTE IN REVERSE. NGERS ALONG THE ROUTE OTHER THEN THOSE DESTINED

		ransport epartment: ransport rovince of KwaZulu-Nata	1	GAZETTE LGKZNG64-2017- MAR REGION: ALL
12.11	FROM THE C LEFT INTO R HIGHWAY AI (EZINDONGE HIMALAYAS INTO LERWI COAST ROA 11.B. JACOB	CORNER OF NGWELE R COAD NO 804, INTO ZIHL ND PROCEED TO CORN ENI) OFFLOAD AND LOA ROAD OFF RAMP, RIGH CK ROAD, LEFT INTO CI D AND RETURN ALONG	JTHU HIGHWAY, SOUTH COAST ROAD, RI	N) ALONG NGQWELE ROAD LEFT INTO MANGOSUTHU J HIGHWAY UTHERN FREEWAY), SDOWNE ROAD, RIGHT DAD, LEFT INTO SOUTH
12.12	FROM THE C LEFT INTO M HIGHWAY(EZ FREEWAY), MAIN ROAD,	CORNER OF NGWELE R IAGOSUTHU HIGHWAY ZINDONGENI) OFF LOAE M13, LEFT INTO EDEN R RIGHT INTO ESCOM R	ND UKHOZI ROAD UMLAZI STATION - PINE DAD AND UKHOZI ROAD (UMLAZI STATIO AND PROCEED TO CORNER OF ROAD 12 O AND LOAD, MANGOSUTHU HIGHWAY, N OAD OFF RAMP, RIGHT INTO STAPLETO DAD, LEFT INTO SHEPSTONE ROAD, RIGH CEED TO TAXI RANK AND RETURN ALON	N) ALONG UKHOZI ROAD, 02 AND MANGOSUTHU 2 FREEWAY, N3 (WESTERN N ROAD, LEFT INTO OLD IT INTO CROMPTON ROAD,
12.13	FROM THE C RIGHT INTO ROAD 1103, LOAD PROC TO SPRINGF TAXIS STOP INANDA ROA N2 AND RET CONDITIONS	CORNER OF NGWELE R MANGOSUTHU HIGHWA RIGHT INTO MANGOSUT EED FROM MANGOSUT FIELD INDUSTERIAL ARE S AND TURN LEFT INTO AD (M21) AT ROCHDALE URN TO UMLAZI ALONG S: NO PASSENGER MAY	ND UKHOZI ROAD UMLAZI STATION - SPR DAD AND UKHOZI ROAD (UMLAZI STATION AY, LEFT INTO JOSIAH DLAMINI ROAD, IN THU HIGHWAY AND PROCEED TO EZINDO HU HIGHWAY INTO ANS ALONG N2, RIGH EA, DROPPING OFF PASSENGERS AND PI SEACOW LAKE ROAD AND RETURN ALC PARK INTERSECTION TURN RIGHT INTO THE SAME ROUTE IN REVERSE. BE PICKED UP AT SPRINGFIELD PARK O HAN THOSE DESTINED FOR UMLAZI.	N) ALONG NGQWELE ROAD TO ROAD 1102, LEFT INTO DNGENI, OFFLOAD AND T INTO INANDA ROAD (M21) CKING UP AT DESIGNATED DNG SEACOW LAKE TO INANDA ROAD, LEFT ONTO
12.14	FROM CORN INTO MANGO INTO ROAD SINQANDU F MPEVU ROA AND PROCE LEFT EDEN I CROMPTON	IER OF NGQWELE ROAI DSUTHU HIGHWAY, LEF 108075 AND RETURN, LI ROAD AND RETURN ALC D, RIGHT INTO ROAD 10 ED TO EZINDONGENI, C ROAD OFF RAMP, RIGH	ID UKHOZI ROAD UMLAZI STATION - ALTE O ND UKHOZI ROAD (UMLAZI STATION) AL FT INTO JASIAH DLAMINI ROAD, RIGHT IN EFT INTO MPEVU ROAD, LEFT INTO SOQA DNG ISINQANDU ROAD INTO SOQALABA A DO2, LEFT INTO ROAD 1103, RIGHT INTO N OFFLOAD AND LOAD, N2 FREEWAY, N3(WI T INTO STAPLETON ROAD, LEFT INTO OL ILL STREET AND PROCEED TO THE TAXI RSE.	LONG UKHOZI ROADRIGHT TO MPEVU ROAD , LEFT ALABA AVENUE INTO AVENUE, RIGHT INTO MANGOSUTHU HIGHWAY ESTERN FREEWAY), M13, D MAIN ROAD, LEFT INTO
12.15	FROM THE C INTO ROAD FREEWAY, N RIGHT INTO GILLITS ROA RIGHT INTO	CORNER OF NGWELE R 1103, LEFT INTO ROAD I3(WESTERN FREEWAY ALBERT ROAD, LEFT IN ID, LEFT INTO RICHMON	ND UKHOZI ROAD UMLAZI STATION - WES OAD AND UKHOZI ROAD (UMLAZI STATIOI 1024 AND PROCEED TO EZINDONGENI OI), RIGHT INTO RICHMOND ROAD, LEFT IN TO ALEXANDRA ROAD, LEFT INTO TRAFF ID ROAD, INTO OLD MAIN ROAD, RIGHT II CEED TO TAXI RANK AND PROCEED TO T RSE.	N) ALONG NGQWELÉ ROAD FFLOAD AND LOAD. N2 TO WESTMEAD ROAD, FORD ROAD, RIGHT INTO NTO CROMPTON STREET,

		transport Department: Transport Province of KwaZulu-Natal		GAZETTE LGKZNG64-2017- MAR REGION: ALL	
1)	Applicatio	on Number: APP0086516	2)	Gazette Number: LGKZNG64-2017-MAR	
3)	ID NO. 50	: MJ MTHETHWA 04265176088 on: KWAMBONAMBI LOCAL & LONG D. T	4) AXI	Applicant Address: PO BOX 9524 KWA-MBONAMBI 3915	
5)		.icence Holder: NOT APPLICABLE)T APPLICABLE	6)	Existing Licence Holder Address: NOT APPLICABLE	
7)	Type of a	pplication: NEW OPERATING LICENCE	8)	Operating Licence Number: LKNKZN0128239	
9)	Vehicle Ty	ype: MINIBUS	10)	1 X 13 (SEATED) + 0 (STANDING)	
11)	Region: U	ITHUNGULU			
12.1	2.1 1.GOINTETHE TO KWA MBONAMBI From Gointhethe Store, turn left pass Mndeni, pass Mhlahlancni to Manazarethen, back to Vela, pass Casoline to P232 (Maphelane Road), go across N2 Freeway, to P232, turn left to Regia Street, go down to KwaMbonambi Taxi Rank				
12.2	2 2.KWAMBONAMBI TO DURBAN STATION From KwaMbonambi Taxi Rank (Lot No. 15977) in Regia Street at KwaMbonambi, go down the road (Regia Street), turn right to P232, go down, turn left to N2 freeway, turn left to M4, go down the road, turn right to M17, go down then turn left to R102, down to Durban Station, offload and return without passengers				
12.3	3.KWAMBONAMBI TO EMPANGENI (A-Rank) From KwaMbonambi Taxi Rank in Regia Street at KwaMbonambi go down the road (Regia Street), turn left to P232, go up the road to P497, turn right to P511 (to Bhubhubhu & Mthwana then turn back to P497, again pass Zonza, Mbabe & Mabhuyeni, go down and turn to R34, go down Ukula Street, turn right to Biyela Street, turn right to Main Street, go to A-Rank Empangeni, offload and return with passengers				
12.4	4.KWAMBONAMBI TO KWANGWANASE From KwaMbonambi Taxi Rank in Regia Street at KwaMbonambi go down the Road (Regia Street), turn right to P231, go down, turn left to N2 Freeway, go down Jozini 19 Road to R22, down Ithala Complex Taxi Rank, offload and return without passengers				
12.5	5.KWAMBONAMBI TO RICHARDSBAY From KwaMbonambi Taxi Rank in Regia Street at KwaMbonambi, go down the road (Regia Street), turn right to P232, go down turn left to N2 Freeway, go down pass Mposa, pass Enseleni, turn left to D249, go up the road turning left to Krugerrand Road, go down to CBD Taxi Rank at Richards Bay, offload and return with passengers				
12.6	6.SOKHULU TO KWAMBONAMBI From Sokhulu Taxi Rank, go down Maphelane Road, pass Casoline Saw Mill, pass Malanga Pan, pass Qedusizi Bottle Store, go across N2 Freeway, go up P232 Road, turn left to Regia Street, go down the Road to KwaMbonambi Taxi Rank				
12.7	From K the roa	d, at the cross Junction (Old Mtubatuba Ro	ad), go straig	yn the Road (Regia Street), turn left to P232, go up ght across to P497, pass Tandaza Store, turn right axi Rank, offload and return without passengers	

		transport Department: Transport Province of KwaZulu-Natal	GAZETTE LGKZNG64-2017- MAR REGION: ALL
12.8	From Kwa	ONAMBI TO MTUBATUBA Mbonambi Taxi Rank in Regia Street at KwaMbonambi, go down the Road down the road, turn left to N2 Frreway, pass Penicuick, Teza, Safari, Kwa M	
	P232, go (TIVE Mbonambi Taxi Rank in Regia Street at KwaMbonambi, go down the Road down the road, turn left to N2 Freeway, pass Penicuick, Teza, Safari, Kwa M e Plaza Rank, offload and return without passengers	
12.9	From Kwa	ONAMBI TO NHLABANE RESERVE Mbonambi Taxi Rank in Regia Street, go down the Road (Regia Street), tur N2 Freeway, turn right to Taner Road, go down to B-Rank, offload and retu	


	transport Department: Transport Province of KwaZulu-Natal		GAZETTE LGKZNG64-2017- MAR REGION: ALL	
1)	Application Number: APP0086386	2)	Gazette Number: LGKZNG64-2017-MAR	
	Application Number: APP0000380 Applicant: ZH MHLONGO ID NO. 4307125492087 Association: NGWELEZANE TAXI ASSOCIATION	2) 4)	Applicant Address: P.O. BOX 7250 EMPANGENI	
5)	Existing Licence Holder: NOT APPLICABLE ID NO. NOT APPLICABLE	6)	3880 Existing Licence Holder Address: NOT APPLICABLE	
	Type of application: NEW OPERATING LICENCE	8)	Operating Licence Number: LGKZN0703000411	
· ·	Vehicle Type: MINIBUS TAXI Region: UTHUNGULU	10)	1 X 9-16 (SEATED) + 0 (STANDING)	
12.1	FROM NGWELEZANE INTO NGWELEZANE ROA (JOHN ROSS HIGHWAY) TURN LEFT INTO GEL CHACKLINE TURN RIGHT INTO GUIDEN GRACI OR RIGHT INTO CBD AND RETURN PROCEED RIGHT INTO R34 (MTUBA ROAD) TURN RIGHT	EIRGANG A HT TURN LI TO JOHN R ALKAN STR	AND TURN INTO ALLUMINA ALLE TO EFT INTO BULLION BOULAVARD TURN LEFT OSS HIGHWAY BY KRUGER RAND AND TURN RAND (BEACHES) AND RETURN.	
12.2	FROM NGWELEZANE TAXI RANK TO POINT WI SETTING DOWN OF PASSENGERS EN ROUTE.		PROVINCE OF KZN ONLY. NO PICKING UP OR	
12.3	ROWELEZANE TO EMPANGENI AND EMPANGENI RAIL. FROM APPROVED TAXI RANK IN NGWELEZANE BY NGWELEZANE ROAD PICK UP AND DROP OF LEFT INTO INKANYAMBA DRIVE AT UMHLATHUZE VILLAGE PICK AND DROP LEFT INTO INQE AVENUE PICK AND DROP LEFT INTO INKANYAMBA DRIVE TURN RIGHT INTO MR166 WESTERN BYPASS PICK AND DROP TURN RIGHT INTO R34 ESHOWE ROAD TURN LEFT INTO MAXWELL STREET DROP OFF TURN RIGHT INTO R34 ESHOWE ROAD TURN LEFT INTO WEIGHTMAN AVENUE PICK AND DROP TURN LEFT INTO APOLO AVE PICK AND DROP TO PRESIDENT SWART AND RETURN.			
12.4		JRN RIGHT		
12.5	ALTERNATIVE FROM NGWELEZANE ROAD TURN LEFT INTO I PRESIDENT SWART PICK UP AND DROP TURN OXLAND STRAIGHT TO MAXWELL STREET PIC RETURN.	I RIGHT INT	O WEIGHTMAN AVENUE TURN RIGHT INTO	
12.6		TO HOSPIT INTO COMI	AL ROAD PICK AND DROP TURN LEFT INTO MERCIAL ROAD PICK AND DROP TURN LEFT	
12.7	FROM APPROVED TAXI RANK IN NGWELEZANI	RIGHT INKA	NYEZI ROAD PICK AND DROP TURN LEFT INTO	



	transport Department: Transport Province of KwaZulu-Natal		GAZETTE LGKZNG64-2017- MAR REGION: ALL	
1)	Application Number: APP0086493	2)	Gazette Number: LGKZNG64-2017-MAR	
3)	Applicant: TT MLAMBO ID NO. 6911010268086 Association: INGWAVUMA TAXI ASSOCIATION	4)	Applicant Address: P O BOX 2257 INGWAVUMA 3968	
5)	Existing Licence Holder: ME MLAMBO ID NO. 5606255361080	6)	Existing Licence Holder Address: P O BOX 2257 INGWAVUMA 3968	
7)	Type of application: RENEWAL AND DECEASED TRANSFER	8)	Operating Licence Number: LKNKZN0115417	
9)	Vehicle Type: MINIBUS	10)	1 X 12 (SEATED) + 0 (STANDING)	
11)	Region: UMKHANYAKUDE			
12.1	INGWAVUMA TAXI ASSOCAITION			
	1. LOCAL ROUTES			
	1. Ingwavuma to Mkuze			
From Ingwavuma Taxi Rank turn left into P443 pass Bhambanana turn right into P522 pass Jozii and Nkonkoni turn left into N2, turn left into Mkuze proceed to taxi rank and return back using the same ro				
12.2	2. Ingwavuma to Ndumo			
	From Ingwavuma to Ndumo turn left to P443 pass Bhambatha pass Makwakwa turn left and pass Mkhasini to Ndumo return back using the same route.			
12.3	3. Ingwavuma to Ngwanase			
	From Ingwavuma Taxi Rank turn left to P443 pass Bhambatha, Sikhemelele, Helandaba, Ezangomeni Road P443 to and proceed to Ngwanase Taxi Rank return back using the same route.			
12.4	4. Ingwavuma to Gwalweni From Ingwavuma to Gwalweni turn right into D138	pass Mtsha	akela and return using the route.	

	Dep Trai	ansport partment: nsport vince of KwaZulu-Natal		GAZETTE LGKZNG64-2017- MAR REGION: ALL	
1)	Application Num	ber: APP0086390	2)	Gazette Number: LGKZNG64-2017-MAR	
3)	Applicant: FP SH ID NO. 800615592 Association: CAT		4)	Applicant Address: 1020 DUNBAR RD CATOR MANOR 4091	
5)	Existing Licence ID NO. 620703573	Holder: TM SHEZI 35088	6)	Existing Licence Holder Address: 22 QUEENS COURT 5 ALIWAL STREET, DURBAN KWAZULU-NATAL KWA-ZULU NATAL 4001	
7)	Type of application TRANSFER AND	on: RENEWAL AND NORMAL COV	8)	Operating Licence Number: LKNKZN015103	
9)	Vehicle Type: MIN	NIBUS TAXI	10)	1 X 9-16 (SEATED) + 0 (STANDING)	
11)	Region: DURBAN	CENTRAL			
12.1	 Route 2 Inward Journey- From Rank No. 70 (Durbar Road) Cato Manor to Durban (Victoria Street Taxi Stop) From Rank No.70 on Durbar Road, along Dunbar Road, right into Wiggins Road, left into Bellair Road,right into Jan Smuts Highway, left into Brickfield Road, left into Randles Road, left into an onramp to the Western Freeway (N3), Eastbound,along the N3,left into anoff-ramp t Berea Road North, roght into Botanic Gardens Road,left into Berea Road South, into Berea Road, into West Street left into Field Street left intoQueens Street right into Victoria Streeet to the end of point on Victoria Street opposite Soldiers'Way bus Rank. 2.1 Alternative - Route From Rank No.70 on Dunbar Road along Dunbar Road,left into Booth Roadinto Francois road,left into Umbilo Road [right into Berea Road into West Street OR into Gale Street, right into Moore Road, left into Warwick Avenue { along Warwick Avenue, left into Canongate Road and proceed to Canongate South Taxi Rank}OR {right into West Street Street, left into Queen Street is Street to the end point on Victoria Street, right into Victoria Street to the end point on Victoria Road and proceed to Canongate South Taxi Rank}OR {right into West Street}]- left into field street Street, left into Queen Street, right into Victoria Street to the end point on Victoria Street opposite Soldiers Way Bus Rank. "RESTRICTED FROM PICKING UP ALONG BEREA ROAD SOUTH AND WEST STREET" 				

	transport Department: Transport Province of KwaZulu-Natal		GAZETTE LGKZNG64-2017- MAR REGION: ALL
12.2	Avenue, left into Borough Road, left into Jan Smuths Highway left into Brickfield I (N3)Eastbound, along the N3, left into a Berea Road South, into Berea Road into Victoria Street to the end point of Victori starting point at the intersection of Nubia right into Borough Road,right into Dunba (Right into Berea Road into West Street {along Warwick Avenue, left into Canons Street} left into Field Street, left into Que opposite Soldier's Way Bus Rank. INW. (CANONGATE SOUTH TAXI RANK)Fro Place/stafford Crescent, along Nubian / Road, left into an On-Ramp to the West Road North, into Old Dutch Road, right i proceed to the end point at Conongate F "RESTRICTED FROM PICKING UP AL RETURN JOURNEY - FROM CANONG Canongate Road, into the Western Free Brickfield Road, right into Jan Smuth Hig right into Borough Road, right into Nubia Avenue and Putney Place and Stafford RETURN JOURNEY - FROM VICTORI/ PLACE. From a pick up point on Victoria Street, into Canongate Road, into the Western into Brickfield Road, right into Jan Smuth	n of Nubian Avenue and Putney Place/Staffo Dunbar Road, right into Wiggins Road, left in Road, left into Randles Road, left into an on- n off-ramp to Bera Road North, right into Bota b West Street, left into Field Street, left into Qu a Street opposite Soldier's Way Bus Rank. A an Avenue and Putney Place/Stafford Cresce ar Road, left into Booth Road, into Francois R or into Gale Street, right into Moore Road, le age Road and proceed to Canongate South ean Street, right into Victoria Street to the end ARD JOURNEY - FROM ENSIMBINI (PUTN bom the starting point at the intersection of Nul Avenue, left into Borough Road, left into Dunl ern Freeway(N3), Eastbound, along the N3, I into Market Road, right into Leopold Street, ir Road south taxi rank. ONG BEREA ROAD SOUTH AND WEST ST ATE SOUTH TAXI RANK (DURBAN) TO: EN avay, (N3), Westbound left into an off-Ramp to ghway, left into Bellair Road, right into Wiggins an Avenue and proceed to the end point at th	nto Bellair Road, right into ramp to the Western Freeway anic Gardens Road, left into ueens Street, right into LTERNATIVE From the ent, along Nubian Avenue, Road, left into Umbilo Road eft into Warwick Avenue Taxi Rank} or Right into West d point on Victoria Street EY PLACE) TO DURBAN bian Avenue and Putney bar Road, right into Wiggins left into an Off-Ramp to Berea nto Conongate Road and TREET" NSIMBINI (PUTNEY PL.) into o Brickfield Road, left into s Road, left into Dunbar Road, ie intersection of Nubian IT:ENSIMBINI - PUTNEY eet, left into Leopold Street, amp to Brickfield Road, left iggins Road, left into Dunbar
12.3	Route 5	int within Province of KZN only. No picking u	p or setting down of
12.4	(CANONGATE SOUTH TAXI RANK) From Rank No.70 on Dunbar Road, alor Jan Smuts Highway, left into Brickfield F Freeway, (N3), Eastbound, (N3), along f North, into Old Dutch Road, right into Mit the end point at Canongate South taxir ra RETURN JOURNEY - FROM CANONG RANK NO:70 (DURBAR ROAD) CATO Into Canongate Road, into Western Free Brickfield Road, right into Jan Smuts Hig Road, along Dunbar Road and proceed RETURN JOURNEY - FROM VICTORIA ROAD) CATO MANOR. From pick up point on victoria Street, rig Canongate Road, into the western Free	ATE ROAD SOUTH TAXI RANK (DURBAN) MANOR. eway (N3), Westbound, left into an Off-Ramp ghway, left into Bellair Road, right into Wiggin to rank no:70 on DunbarRoad. A STREET TAXI STOP TO STARTING POIN ht into Queen Street, right into Russel Street way (N3) Westbound, left into an Off-Ramp to ghway, left into Bellair Road, right into Wiggin	into Bellair Road,right into Ramp to the Western North, along Berea Road nongate Road and proceed to) TO STARTING POINT:) to Brickfield Road, left into ns Road, left into Dunbar NT: RANK NO:70 (DUNBAR t, left into Leopold Street, into o Brickfield Road, left into



		transport Department: Transport Province of KwaZulu-Natal			GAZETTE LGKZNG64-2017- MAR REGION: ALL
1)	Application	Number: APP0086331	2)	Gazette Number: LG	KZNG64-2017-MAR
3)	ID NO. 660	VB MNCUBE 5165330085 n: NQUTHU DISTRICT PIONEERS TAXI	4)	Applicant Address: P O BOX 2209 NQUTHU KWAZULU-NATAL 3135	
5)		cence Holder: S MNCUBE 6020096083	6)	Existing Licence Hol PO BOX 30 MAGABENI AREA NQUTHU KWA-ZULU NATAL 3135	der Address:
7)	OPERATIN	plication: DECEASED TRANSFER AND NEW G LICENCE	8)		umber: LKNKZN0110568
		pe: MINIBUS TAXI	10)	1 X 9-16 (SEATED) +	0 (STANDING)
	Region: UN				
	.1 ROUTE 3 FROM NQUTHU TO DURBAN From Nquthu Taxi Rank into and along R68 to Babanango,right into R34,passing through Melmoth,right into R66 passing through Eshowe,proceedalong R66,right into R102 to Ngingindlovu and proceed to stanger along R102,passing through Stanger and to N2,right into R1020/N2 and proceed direct to Durban into R102 into Umngeni Road (R102) setting down at Durban Station and proceed along Umngeni Road into Soldiers Way,right into Leopold Street,left into Market Street,right into Smith Street,right into warwick Avenue,into University Avenue Taxi Rank and return along Warwick Avenue,right into Alice Street,left into Albert Street,right into Umngeni Road and return to Nquthu along the forward route in reverse.				
12.2	FROM N From No along R	ROUTE 4 FROM NQUTHU TO EMPANGENI From Nquthu Taxi Rank along the same route as in 3above,up to Nkwalini along R66 at Kwalini turn left into and along R34,which becomes Main Road and procced direct to Empangeni Taxi Rank and return the forward route in reverse.			at Kwalini turn left into and d return the forward route in
12.3	FROM N From No proceed	ROUTE 5. FROM NQUTU TO NEWCASLE From Nquthu Taxi rank into and along into and along P54 to blood River,into R34(p41),into R37,left into N11 and proceed to Newcastle,into Allen Street at the last robot turn left and right to Newcastle Taxi rank return to Nquthu along the forward route in reverse.			
12.4	FROM N	ROUTE 6. FROM NQUTHU TO EMONDLO From Nquthu to Emondlo Taxi rank along P54,turn off at Masondo Crossing which becomes R9 picking up and dropping off en route and return along the forward route in reverse.			
12.5	FROM N From No Mondlo/ R43 and return al RESTRI	ROUTE 7. FROM NQUTHU TO VRYHEID From Nquthu into and along P54,turn off at Masondo Crossing which becomes R9,proceed along Mondlo/Gobinsimbi which becomes r14 and proceed to juction of Vryheid and Melmoth Roads which becomes R43 and proceed to Utrecht Street in Vryheid.at the first robot,turn right and short left Vryheid Taxi Rank and return along the forward route in reverse. RESTRICTIONS: RESTRICTED FROM PICKING UP OR SETTING DOWN AT MONDLO EITHER WAY.			

	transport Department: Transport Province of KwaZulu-Natal	GAZETTE LGKZNG64-2017- MAR REGION: ALL
12.6	ROUTE 8. FROM NQUTHU TO NKANDLA From Nquthu Taxi Rank into and along R68 to Fortlouis,into and along P50-3 straig return along the forward route in reverse.	ht to Nkandla Taxi Rank and
12.7	ROUTE 0 CHARTER SERVICE FROM NQUTHU TAXI RANK TO POINT WITHIN THE PROVINCE OF KZN ONLY SETTING DOWN OF PASSENGERS EN ROUTE.	. NO PICKING UP OR

MUNICIPAL NOTICES • MUNISIPALE KENNISGEWINGS

MUNICIPAL NOTICE 36 OF 2017

ENDUMENI MUNICIPALITY

PUBLIC NOTICE CALLING FOR INSPECTION OF GENERAL VALUATION ROLL AND LODGING OF OBJECTIONS

Notice is hereby given that the period for public inspection of the General Valuation Roll for 2017 - 2022, and the closing date for the lodging of objections against any matter reflected in or omitted from the valuation roll, has been extended from 7 April 2017 to **26 April 2017**.

For enquiries please contact Nic Bezuidenhoudt or Mohamed Adam on 034 – 212 2121 extension 2218/2267 during normal office hours, or by email to <u>nicb@endumeni.gov.za</u> or <u>mohamed@endumeni.gov.za</u>

T. P. BIYELA MUNICIPAL MANAGER **NOTICE No. 39/2017**

MUNISIPALE KENNISGEWING 36 VAN 2017

ENDUMENI MUNISIPALITEIT

OPENBARE KENNISGEWING MET BEROEP OP INSPEKSIE VAN ALGEMENE WAARDASIELYS EN INDIEN VAN BESWARE

Kennis geskied hiermee dat die tydperk vir openbare inspeksie van die Algemene Waardasierol 2017 - 2022, en die sluitingsdatum vir die indiening van besware teen enige aangeleentheid wat daarin verskyn, of wat daaruit weggelaat is, verleng is van 7 April 2017 tot **26 April 2017**.

Enige navrae kan gerig word aan Nic Bezuidenhoudt of Mohamed Adam by telefonnommer 034 – 212 2121 uitbreiding 2218/2267 gedurende normale kantoorure, of per e-pos aan nicb@endumeni.gov.za of mohamed@endumeni.gov.za

T. P. BIYELA MUNISIPALE BESTUURDER

KENNISGEWING No. 39/2017

UMASIPALA WASENDUMENI

ISAZISO ESIMEMA UMPHAKATHI UKUBA UZOHLOLA UHLU LWEZILINGANISOMANANI

Niyaziswa ukuthi isikhathi sokuhlola iGeneral Valuation Roll ka 2017 - 2022, kanye nokuvalwa kosuku lokufaka izikhalazo mayelana nezihloko ezilapho noma ezingafakwanga ku valuation roll, sesiqhutshekiselwe ukuthi kusukele ku 7 April 2017 kuya ku **26 April 2017**.

Uma ufuna ukubuza sicela ushayele uNic Bezuidenhoudt noma uMohamed Adam kule nombolo yocingo 034 – 212 2121 extension 2218/2267, noma usebenzise leli kheli lombikombani (email) nicb@endumeni.gov.za noma mohamed@endumeni.gov.za

T. P. BIYELA IMENENJA KAMASIPALA

ISAZISO ESINGUNOMBOLO 39/2017

This gazette is also available free online at www.gpwonline.co.za

Printed by and obtainable from the Government Printer, Bosman Street, Private Bag X85, Pretoria, 0001. Contact Centre Tel: 012-748 6200. eMail: info.egazette@gpw.gov.za Publications: Tel: (012) 748 6053, 748 6061, 748 6065