

# KwaZulu-Natal Province KwaZulu-Natal Province Isifundazwe saKwaZulu-Natali

# Provincial Gazette • Provinsiale Koerant • Igazethi Yesifundazwe

(Registered at the post office as a newspaper) • (As 'n nuusblad by die poskantoor geregistreer) (Irejistiwee njengephephandaba eposihhovisi)

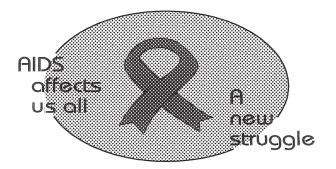
## **PIETERMARITZBURG**

Vol. 11

3 AUGUST 2017 3 AUGUSTUS 2017 3 KUNCWABA 2017 No. 1863

# Part 1 of 3

# We all have the power to prevent AIDS



Prevention is the cure

AIDS HEWUNE

0800 012 322

DEPARTMENT OF HEALTH

N.B. The Government Printing Works will not be held responsible for the quality of "Hard Copies" or "Electronic Files" submitted for publication purposes





## **IMPORTANT NOTICE:**

THE GOVERNMENT PRINTING WORKS WILL NOT BE HELD RESPONSIBLE FOR ANY ERRORS THAT MIGHT OCCUR DUE TO THE SUBMISSION OF INCOMPLETE / INCORRECT / ILLEGIBLE COPY.

No future queries will be handled in connection with the above.

## **CONTENTS**

		Gazette No.	Page No.
	GENERAL NOTICES • ALGEMENE KENNISGEWINGS		
28	National Environmental Management Act (107/1998): Public Participation Process for proposed Jozini Telecommunications Mast Development	1863	11
29	KwaZulu-Natal Gaming and Betting Act (8/2010): Notice of application in terms of section 46 of the Act		12
29	KwaZulu-Natal Gaming and Betting Act (8/2010): Kennisgewing van aansoeke ingevolge van artikel 46 van die Wet	1863	13
41	Road Carrier Permits: KwaZulu-Natal	1863	15
	MUNICIPAL NOTICES • MUNISIPALE KENNISGEWINGS		
106	Municipal Finance Management Act (56/2003): Umvoti Municipality: Assessment of Rates 2017/2018	1863	277

# Closing times for ORDINARY WEEKLY KWAZULU-NATAL PROVINCIAL GAZETTE

The closing time is **15:00** sharp on the following days:

- 28 December, Wednesday, for the issue of Thursday 05 January 2017
- 05 January, Thursday, for the issue of Thursday 12 January 2017
- 12 January, Thursday, for the issue of Thursday 19 January 2017
- 19 January, Thursday, for the issue of Thursday 26 January 2017
- 26 January, Thursday, for the issue of Thursday 02 February 2017
- 02 February, Thursday, for the issue of Thursday 09 February 2017
- 09 February, Thursday, for the issue of Thursday 16 February 2017
- 16 February, Thursday, for the issue of Thursday 23 February 2017
- 23 February, Thursday, for the issue of Thursday 02 March 2017
- 02 March, Thursday, for the issue of Thursday 09 March 2017
- 09 March, Thursday, for the issue of Thursday 16 March 2017
- 15 March, Wednesday, for the issue of Thursday 23 March 2017
- 23 March, Thursday, for the issue of Thursday 30 March 2017
- 30 March, Thursday, for the issue of Thursday 06 April 2017
- 06 April, Thursday, for the issue of Thursday 13 April 2017
- 11 April, Tuesday, for the issue of Thursday 20 April 2017
- 20 April, Thursday, for the issue of Thursday 27 April 2017
- 25 April, Tuesday, for the issue of Thursday 04 May 2017
- 04 May, Thursday, for the issue of Thursday 11 May 2017
- 11 May, Thursday, for the issue of Thursday 18 May 2017
- 18 May, Thursday, for the issue of Thursday 25 May 2017
- 25 May, Thursday, for the issue of Thursday 01 June 2017
- 01 June, Thursday, for the issue of Thursday 08 June 2017 08 June, Thursday, for the issue of Thursday 15 June 2017
- 14 June, Wednesday, for the issue of Thursday 22 June 2017
- 22 June, Thursday, for the issue of Thursday 29 June 2017
- 29 June, Thursday, for the issue of Thursday 06 July 2017
- 06 July, Thursday, for the issue of Thursday 13 July 2017
- 13 July, Thursday, for the issue of Thursday 20 July 2017
- 20 July, Thursday, for the issue of Thursday 27 July 2017
- 27 July, Thursday, for the issue of Thursday 03 August 2017
- 02 August, Wednesday, for the issue of Thursday 10 August 2017
- 10 August, Thursday, for the issue of Thursday 17 August 2017
- 17 August, Thursday, for the issue of Thursday 24 August 2017
- 24 August, Thursday, for the issue of Thursday 31 August 2017
- 31 August, Thursday, for the issue of Thursday 07 September 2017
- 07 September, Thursday, for the issue of Thursday 14 September 2017
- 14 September, Thursday, for the issue of Thursday 21 September 2017
- 20 September, Wednesday, for the issue of Thursday 28 September 2017
- 28 September, Thursday, for the issue of Thursday 05 October 2017
- 05 October, Thursday, for the issue of Thursday 12 October 2017
- 12 October, Thursday, for the issue of Thursday 19 October 2017
- 19 October, Thursday, for the issue of Thursday 26 October 2017
- 26 October, Thursday, for the issue of Thursday 02 November 2017 02 November, Thursday, for the issue of Thursday 09 November 2017
- 09 November, Thursday, for the issue of Thursday 16 November 2017
- 16 November, Thursday, for the issue of Thursday 23 November 2017
- 23 November, Thursday, for the issue of Thursday 30 November 2017
- 30 November, Thursday, for the issue of Thursday 07 December 2017 07 December, Thursday, for the issue of Thursday 14 December 2017
- 14 December, Thursday, for the issue of Thursday 21 December 2017
- 19 December, Tuesday, for the issue of Thursday 28 December 2017

# **LIST OF TARIFF RATES**

# FOR PUBLICATION OF NOTICES

## COMMENCEMENT: 1 APRIL 2016

## **NATIONAL AND PROVINCIAL**

Notice sizes for National, Provincial & Tender gazettes 1/4, 2/4, 3/4, 4/4 per page. Notices submitted will be charged at R1000 per full page, pro-rated based on the above categories.

Pricing for National, Provincial - Variable Priced Notices				
Notice Type	Page Space	New Price (R)		
Ordinary National, Provincial	1/4 - Quarter Page	250.00		
Ordinary National, Provincial	2/4 - Half Page	500.00		
Ordinary National, Provincial	3/4 - Three Quarter Page	750.00		
Ordinary National, Provincial	4/4 - Full Page	1000.00		

## **EXTRA-ORDINARY**

All Extra-ordinary National and Provincial gazette notices are non-standard notices and attract a variable price based on the number of pages submitted.

The pricing structure for National and Provincial notices which are submitted as **Extra ordinary submissions** will be charged at **R3000** per page.

The **Government Printing Works** (**GPW**) has established rules for submitting notices in line with its electronic notice processing system, which requires the use of electronic *Adobe* Forms. Please ensure that you adhere to these guidelines when completing and submitting your notice submission.

## CLOSING TIMES FOR ACCEPTANCE OF NOTICES

- 1. The Government Gazette and Government Tender Bulletin are weekly publications that are published on Fridays and the closing time for the acceptance of notices is strictly applied according to the scheduled time for each gazette.
- 2. Please refer to the Submission Notice Deadline schedule in the table below. This schedule is also published online on the Government Printing works website <a href="https://www.gpwonline.co.za">www.gpwonline.co.za</a>

All re-submissions will be subject to the standard cut-off times. All notices received after the closing time will be rejected.

Government Gazette Type	Publication Frequency	Publication Date	Submission Deadline	Cancellations Deadline
National Gazette	Weekly	Friday	Friday 15h00 for next Friday	Tuesday, 15h00 - 3 days prior to publication
Regulation Gazette	Weekly	Friday	Friday 15h00, to be published the following Friday	Tuesday, 15h00 - 3 days prior to publication
Petrol Price Gazette	As required	First Wednesday of the month	One week before publication	3 days prior to publication
Road Carrier Permits	Weekly	Friday	Thursday 15h00, to be published the following Friday	3 days prior to publication
Unclaimed Monies (justice, labour or lawyers)	January / As required 2 per year	Any	15 January / As required	3 days prior to publication
Parliament (acts, white paper, green paper)	As required	Any		3 days prior to publication
Manuals	As required	Any	None	None
State of Budget (National Treasury)	Monthly	Any	7 days prior to publication	3 days prior to publication
Legal Gazettes A, B and C	Weekly	Friday	One week before publication	Tuesday, 15h00 - 3 days prior to publication
Tender Bulletin	Weekly	Friday	Friday 15h00 for next Friday	Tuesday, 15h00 - 3 days prior to publication
Gauteng	Weekly	Wednesday	Two weeks before publication	3 days after submission deadline
Eastern Cape	Weekly	Monday	One week before publication	3 days prior to publication
Northern Cape	Weekly	Monday	One week before publication	3 days prior to publication
North West	Weekly	Tuesday	One week before publication	3 days prior to publication
KwaZulu-Natal	Weekly	Thursday	One week before publication	3 days prior to publication
Limpopo	Weekly	Friday	One week before publication	3 days prior to publication
Mpumalanga	Weekly	Friday	One week before publication	3 days prior to publication
Gauteng Liquor License Gazette	Monthly	Wednesday before the First Friday of the month	Two weeks before publication	3 days after submission deadline
Northern Cape Liquor License Gazette	Monthly	First Friday of the month	Two weeks before publication	3 days after submission deadline
National Liquor License Gazette	Monthly	First Friday of the month	Two weeks before publication	3 days after submission deadline
Mpumalanga Liquor License Gazette	2 per month	Second & Fourth Friday	One week before	3 days prior to publication

## EXTRAORDINARY GAZETTES

3. Extraordinary Gazettes can have only one publication date. If multiple publications of an Extraordinary Gazette are required, a separate Z95/Z95Prov Adobe Forms for each publication date must be submitted.

## Notice Submission Process

- 4. Download the latest *Adobe* form, for the relevant notice to be placed, from the **Government Printing Works** website <a href="https://www.gpwonline.co.za">www.gpwonline.co.za</a>.
- The Adobe form needs to be completed electronically using Adobe Acrobat / Acrobat Reader. Only
  electronically completed Adobe forms will be accepted. No printed, handwritten and/or scanned Adobe forms
  will be accepted.
- 6. The completed electronic *Adobe* form has to be submitted via email to <a href="mailto:submit.egazette@gpw.gov.za">submit.egazette@gpw.gov.za</a>. The form needs to be submitted in its original electronic *Adobe* format to enable the system to extract the completed information from the form for placement in the publication.
- Every notice submitted must be accompanied by an official GPW quotation. This must be obtained from the eGazette Contact Centre.
- 8. Each notice submission should be sent as a single email. The email **must** contain **all documentation relating** to a particular notice submission.
  - 8.1. Each of the following documents must be attached to the email as a separate attachment:
    - 8.1.1. An electronically completed Adobe form, specific to the type of notice that is to be placed.
      - 8.1.1.1. For National *Government Gazette* or *Provincial Gazette* notices, the notices must be accompanied by an electronic Z95 or Z95Prov *Adobe* form
      - 8.1.1.2. The notice content (body copy) **MUST** be a separate attachment.
    - 8.1.2. A copy of the official **Government Printing Works** quotation you received for your notice . (Please see Quotation section below for further details)
    - 8.1.3. A valid and legible Proof of Payment / Purchase Order: **Government Printing Works** account customer must include a copy of their Purchase Order. **Non-Government Printing Works** account customer needs to submit the proof of payment for the notice
    - 8.1.4. Where separate notice content is applicable (Z95, Z95 Prov and TForm 3, it should **also** be attached as a separate attachment. (*Please see the Copy Section below, for the specifications*).
    - 8.1.5. Any additional notice information if applicable.
- 9. The electronic *Adobe* form will be taken as the primary source for the notice information to be published. Instructions that are on the email body or covering letter that contradicts the notice form content will not be considered. The information submitted on the electronic *Adobe* form will be published as-is.
- 10. To avoid duplicated publication of the same notice and double billing, Please submit your notice ONLY ONCE.
- 11. Notices brought to **GPW** by "walk-in" customers on electronic media can only be submitted in *Adobe* electronic form format. All "walk-in" customers with notices that are not on electronic *Adobe* forms will be routed to the Contact Centre where they will be assisted to complete the forms in the required format.
- 12. Should a customer submit a bulk submission of hard copy notices delivered by a messenger on behalf of any organisation e.g. newspaper publisher, the messenger will be referred back to the sender as the submission does not adhere to the submission rules.

## **Q**UOTATIONS

- 13. Quotations are valid until the next tariff change.
  - 13.1. *Take note:* **GPW**'s annual tariff increase takes place on *1 April* therefore any quotations issued, accepted and submitted for publication up to *31 March* will keep the old tariff. For notices to be published from 1 April, a quotation must be obtained from **GPW** with the new tariffs. Where a tariff increase is implemented during the year, **GPW** endeavours to provide customers with 30 days' notice of such changes.
- 14. Each quotation has a unique number.
- 15. Form Content notices must be emailed to the *eGazette* Contact Centre for a quotation.
  - 15.1. The *Adobe* form supplied is uploaded by the Contact Centre Agent and the system automatically calculates the cost of your notice based on the layout/format of the content supplied.
  - 15.2. It is critical that these *Adobe* Forms are completed correctly and adhere to the guidelines as stipulated by **GPW**.

## 16. APPLICABLE ONLY TO GPW ACCOUNT HOLDERS:

- 16.1. GPW Account Customers must provide a valid GPW account number to obtain a quotation.
- 16.2. Accounts for GPW account customers must be active with sufficient credit to transact with GPW to submit notices.
  - 16.2.1. If you are unsure about or need to resolve the status of your account, please contact the **GPW** Finance Department prior to submitting your notices. (If the account status is not resolved prior to submission of your notice, the notice will be failed during the process).

## 17. APPLICABLE ONLY TO CASH CUSTOMERS:

- 17.1. Cash customers doing **bulk payments** must use a **single email address** in order to use the **same proof of payment** for submitting multiple notices.
- 18. The responsibility lies with you, the customer, to ensure that the payment made for your notice(s) to be published is sufficient to cover the cost of the notice(s).
- 19. Each quotation will be associated with one proof of payment / purchase order / cash receipt.
  - 19.1. This means that the quotation number can only be used once to make a payment.

## COPY (SEPARATE NOTICE CONTENT DOCUMENT)

- 20. Where the copy is part of a separate attachment document for Z95, Z95Prov and TForm03
  - 20.1. Copy of notices must be supplied in a separate document and may not constitute part of any covering letter, purchase order, proof of payment or other attached documents.

The content document should contain only one notice. (You may include the different translations of the same notice in the same document).

20.2. The notice should be set on an A4 page, with margins and fonts set as follows:

Page size = A4 Portrait with page margins: Top = 40mm, LH/RH = 16mm, Bottom = 40mm; Use font size: Arial or Helvetica 10pt with 11pt line spacing;

Page size = A4 Landscape with page margins: Top = 16mm, LH/RH = 40mm, Bottom = 16mm; Use font size: Arial or Helvetica 10pt with 11pt line spacing;

## **C**ANCELLATIONS

- 21. Cancellation of notice submissions are accepted by GPW according to the deadlines stated in the table above in point 2. Non-compliance to these deadlines will result in your request being failed. Please pay special attention to the different deadlines for each gazette. Please note that any notices cancelled after the cancellation deadline will be published and charged at full cost.
- 22. Requests for cancellation must be sent by the original sender of the notice and must accompanied by the relevant notice reference number (N-) in the email body.

## **A**MENDMENTS TO NOTICES

23. With effect from 01 October 2015, **GPW** will not longer accept amendments to notices. The cancellation process will need to be followed according to the deadline and a new notice submitted thereafter for the next available publication date.

## REJECTIONS

- 24. All notices not meeting the submission rules will be rejected to the customer to be corrected and resubmitted. Assistance will be available through the Contact Centre should help be required when completing the forms. (012-748 6200 or email <a href="mailto:info.egazette@gpw.gov.za">info.egazette@gpw.gov.za</a>). Reasons for rejections include the following:
  - 24.1. Incorrectly completed forms and notices submitted in the wrong format, will be rejected.
  - 24.2. Any notice submissions not on the correct Adobe electronic form, will be rejected.
  - 24.3. Any notice submissions not accompanied by the proof of payment / purchase order will be rejected and the notice will not be processed.
  - 24.4. Any submissions or re-submissions that miss the submission cut-off times will be rejected to the customer. The Notice needs to be re-submitted with a new publication date.

## APPROVAL OF NOTICES

- 25. Any notices other than legal notices are subject to the approval of the Government Printer, who may refuse acceptance or further publication of any notice.
- 26. No amendments will be accepted in respect to separate notice content that was sent with a Z95 or Z95Prov notice submissions. The copy of notice in layout format (previously known as proof-out) is only provided where requested, for Advertiser to see the notice in final Gazette layout. Should they find that the information submitted was incorrect, they should request for a notice cancellation and resubmit the corrected notice, subject to standard submission deadlines. The cancellation is also subject to the stages in the publishing process, i.e. If cancellation is received when production (printing process) has commenced, then the notice cannot be cancelled.

## GOVERNMENT PRINTER INDEMNIFIED AGAINST LIABILITY

- 27. The Government Printer will assume no liability in respect of—
  - 27.1. any delay in the publication of a notice or publication of such notice on any date other than that stipulated by the advertiser;
  - 27.2. erroneous classification of a notice, or the placement of such notice in any section or under any heading other than the section or heading stipulated by the advertiser;
  - 27.3. any editing, revision, omission, typographical errors or errors resulting from faint or indistinct copy.

## LIABILITY OF ADVERTISER

28. Advertisers will be held liable for any compensation and costs arising from any action which may be instituted against the Government Printer in consequence of the publication of any notice.

## **CUSTOMER INQUIRIES**

Many of our customers request immediate feedback/confirmation of notice placement in the gazette from our Contact Centre once they have submitted their notice – While **GPW** deems it one of their highest priorities and responsibilities to provide customers with this requested feedback and the best service at all times, we are only able to do so once we have started processing your notice submission.

**GPW** has a 2-working day turnaround time for processing notices received according to the business rules and deadline submissions.

Please keep this in mind when making inquiries about your notice submission at the Contact Centre.

- 29. Requests for information, quotations and inquiries must be sent to the Contact Centre ONLY.
- 30. Requests for Quotations (RFQs) should be received by the Contact Centre at least **2 working days** before the submission deadline for that specific publication.

## PAYMENT OF COST

- 31. The Request for Quotation for placement of the notice should be sent to the Gazette Contact Centre as indicated above, prior to submission of notice for advertising.
- 32. Payment should then be made, or Purchase Order prepared based on the received quotation, prior to the submission of the notice for advertising as these documents i.e. proof of payment or Purchase order will be required as part of the notice submission, as indicated earlier.
- 33. Every proof of payment must have a valid **GPW** quotation number as a reference on the proof of payment document.
- 34. Where there is any doubt about the cost of publication of a notice, and in the case of copy, an enquiry, accompanied by the relevant copy, should be addressed to the Gazette Contact Centre, **Government Printing Works**, Private Bag X85, Pretoria, 0001 email: info.egazette@gpw.gov.za before publication.
- 35. Overpayment resulting from miscalculation on the part of the advertiser of the cost of publication of a notice will not be refunded, unless the advertiser furnishes adequate reasons why such miscalculation occurred. In the event of underpayments, the difference will be recovered from the advertiser, and future notice(s) will not be published until such time as the full cost of such publication has been duly paid in cash or electronic funds transfer into the **Government Printing Works** banking account.
- 36. In the event of a notice being cancelled, a refund will be made only if no cost regarding the placing of the notice has been incurred by the Government Printing Works.
- 37. The **Government Printing Works** reserves the right to levy an additional charge in cases where notices, the cost of which has been calculated in accordance with the List of Fixed Tariff Rates, are subsequently found to be excessively lengthy or to contain overmuch or complicated tabulation.

## **Proof of publication**

- 38. Copies of any of the *Government Gazette* or *Provincial Gazette* can be downloaded from the **Government Printing Works** website <a href="https://www.gpwonline.co.za">www.gpwonline.co.za</a> free of charge, should a proof of publication be required.
- 39. Printed copies may be ordered from the Publications department at the ruling price. The **Government Printing Works** will assume no liability for any failure to post or for any delay in despatching of such *Government Gazette*(s).

## **GOVERNMENT PRINTING WORKS CONTACT INFORMATION**

Physical Address:Postal Address:GPW Banking Details:Government Printing WorksPrivate Bag X85Bank: ABSA Bosman Street149 Bosman StreetPretoriaAccount No.: 405 7114 016Pretoria0001Branch Code: 632-005

For Gazette and Notice submissions: Gazette Submissions: E-mail: <a href="mailto:submit.egazette@gpw.gov.za">submit.egazette@gpw.gov.za</a>
For queries and quotations, contact: Gazette Contact Centre: E-mail: <a href="mailto:info.egazette@gpw.gov.za">info.egazette@gpw.gov.za</a>

Tel: 012-748 6200

Contact person for subscribers: Mrs M. Toka: E-mail: subscriptions@gpw.gov.za

**Tel:** 012-748-6066 / 6060 / 6058

Fax: 012-323-9574

Date: 03 August 2017

## GENERAL NOTICES • ALGEMENE KENNISGEWINGS

## **NOTICE 28 OF 2017**

## **Environmental Notification**

## Public Participation Process for proposed Jozini Telecommunications Mast Development

## Application for Basic Assessment to undertake the following activities

MTN Pty (Ltd), the applicant has appointed ACE Environmental Solutions as the competent Environmental Assessment Practitioner to apply for Environmental Authorization in terms of "Listing Notice 3" MAPS (version 2 January 2011) EDTEA and Government Gazette R985, published in terms of section 24(2) and 24M of the National Environmental Management Act, 1998 (Act 107 of 1998) on in Gazette R985, published on 4 December 2014

## **Proposed project Development**:

MTN intends constructing a 54m Telecommunication mast with a footprint of 144m² within the Jozini Local Municipality to supplement increased and improved national MTN coverage footprint enabling users to communicate on the MTN network.

## Location:

Proposed site for the Telecommunication Mast is located at 27°22'49.9"S 31°59'57.10"E

Alternatives: Considered

Alternative 1: Monopole – Not Suitable

Alternative 2: Tree mast – Not Suitable

Interested and affected parties (I&APs) are invited to provide written comments. I&APs should refer and must provide their comments together with their name, contact details (preferred method of notification, e.g. e-mail address or fax number) and an indication of any direct business, financial, personal or other interest which they have in the application to the contact person indicated below within 30 days from the date of this notice. For a copy of the Basic Assessment and all related documents please refer to <a href="www.ace-environmental.co.za">www.ace-environmental.co.za</a> or alternatively contact the relevant contacts displayed below.

Should you have any further queries please call ACE Environmental Solutions on **014 001 7005** or fax to **086 565 9264**. Alternatively E-mail <a href="mailto:admin@ace-environmental.co.za">admin@ace-environmental.co.za</a>

Your solution to any environmental challenge

PO BOX 782 Bela Bela 0480 - 13 Malebone Park , Bela Bela, 0480 - Fax: 086 565 9264 - www.ace-environmental.co.za - Company registration number: CK 2005/075/149/23

## **NOTICE 29 OF 2017**



# NOTICE OF APPLICATION IN TERMS OF SECTION 46 OF THE KWAZULU-NATAL GAMING AND BETTING ACT, 2010 (ACT NO. 8 OF 2010).

In terms of Section 34, read with Regulation 14 of the KwaZulu-Natal Gaming and Betting Act, 2010 (Act No. 8
of 2010), notice is hereby given for an application received for registration for Certificate of Suitability. The
application is mentioned below:

Applicant	Address
Bidvest Protea Coin (Pty) Ltd	123 Sandile Thusi Road Greyville Durban

## 2. Public inspection of application

The above mentioned application will, subject to any ruling by the Board to the contrary in accordance with the provisions of section 34 of the KwaZulu-Natal Gaming and Betting Act, 2010 (Act No. 08 of 2010), be open for public inspection at the offices of the Board at the address mentioned below for the period from **03 August 2017 to 05 September 2017.** 

The KZN Gaming & Betting Board

Ground Floor (South Tower) Room G135 Natalia Building 330 Langalibalele Street PIETERMARITZBURG, 3201

## 3. Invitation to lodge representations

Interested persons are hereby invited to lodge any representations in respect of the applicant by no later than 16:00 on 05 September 2017.

Representations should be in writing and must contain at least the following information:

- (a) The name of the applicant to whom the representations relate
- (b) The ground(s) on which representations are made.
- (c) The name, address and telephone number of the person submitting the representations.
- (d) An indication as to whether or not the person making the representations wishes to make oral representations when the Board hears the application.

Any representations that do not contain all of the information referred to in paragraph 3 above, will be deemed not to have been lodged with the Board and will not be considered by the Board.

Representations should be addressed to:

The Chief Executive Officer KwaZulu-Natal Gaming and Betting Board Private Bag X9102 PIETERMARITZBURG 3200

or faxed to either: (033) 342 7853.

## **KENNISGEWING 29 VAN 2017**



# KENNSIGEWING VAN AANSOEKE INGEVOLGE VAN ARTIKEL 46 VAN DIE KWAZULU-NATAL WET OP DOBBELLARY EN WEDDERY RAAD 2010, (WET NO. 08 VAN 2010).

 Ingevolge Artikel 34, gelees met Regulasie 14 van die KwaZulu-Natal Gaming and Betting Act, 2010 (Wet No. 8 van 2010), word hierby kennis gegee vir 'n aansoek wat ontvang is vir registrasie vir sertifikaat van geskiktheid. Die aansoek word hieronder genoem:

Applikaant	Adres
Bidvest Protea Coin (Edms) Bpk	123 Sandile Thusi Road Greyville Durban

## 2. Openbare inspeksie van aansoek

Die aansoek lê, behoudens enige teenstrydige reëling deur die raad in ooreenstemming met die bepalings van artikel 34 van die KwaZulu-Natal Dobbelary en Weddery Wet, 2010 (Wet No. 08 van 2010), vir openbare inspeksie ter insae by die kantoor van die Raad by die ondergemelde adres vir die tydperk van **03 Augustus 2017 tot 05 September 2017.** 

KwaZulu-Natal Dobbelary en Weddery Raad Grondvloer (Suid Toring) Kamer G135 Natalia Gebou Langalibalele Straat 330 Pietermaritzburg 3201

## 3. Uitnodiging om vertoë te rig

Belanghebbende persone word hierby uitgenooi om enige vertoë ten opsigte van die aansoeker te rig teen nie later as 16:00 op 05 September 2017. Vertoë moet skriftelik geskied en moet minstens die volgende inligting bevat:

- (a) Die name van die aansoeker waarop die vertoë betrekking het;
- (b) Die grond(e) waarop die vertoë berus;
- (c) Die naam, adres en telefoonnommer van die persoon wat die vertoë rig en
- (d) 'n Aanduiding of die persoon wat die vertoë rig ook mondelikse vertoë wil rig, aldan nie, wanneer die raad die aansoek aanhoor.

Enige vertoë wat nie al die besonderhede bevat wat in paragraaf 3 vermeld word nie, sal geag word nie by die raad ingedien te wees nie en sal nie deur die raad oorweeg word nie.

Vertoë moet gerig word aan:

Die Hoof- Uitvoerende Beampte KwaZulu-Natal Dobbelary en Weddery Raad Privaat sak 9102 Pietermaritzburg 3200

Of per faks gestuur word na: (033) 342 7853.



## ISAZISO NGESICELO ESAMUKELIWE NGOKOMTHETHO 46 WEZOKUGEMBULA WAKWAZULU-NATALI KA 2010

Ngokomthetho 34 wezokuGembula, ofundwa kanye Nomthethonqubo 14 waKwaZulu-Natali (uMthetho No. 08
ka 2010), lesi yisaziso sesicelo esitholiwe sokubhalisa isitifiketi sokufaneleka. Ngokwesicelo esibhalwe
ngezansi:

Umfakisicelo	Ikheli
Bidvest Protea Coin (Pty) Ltd	123 Sandile Thusi Road Greyville Durban

#### 2. Ukuhlolwa kwesicelo ngumphakathi

Lesi sicelo esibalulwe ngenhla, kuye ngokuhambisana nanoma yisiphi isinqumo seBhodi esiphikisayo ngokwezinhlinzeko zesigaba 34 soMthetho wezokuGembula waKwaZulu-Natali ka2010 ( uMthetho No. 08 ka 2010), isicelo sizokwazi ukubonwa ngumphakathi emahhovisi eBhodi kuleli kheli elibhalwe ngezansi esikhathini esisukela kumhla zingu 03 ku Ncwaba 2017 kuya mhla zingu 05 ku Mandulo 2017.

KwaZulu-Natal Gaming and Betting Board Ground Floor (South Tower) Room G135 Natalia Building 330 Longalibalele Street PIETERMARITZBURG 3201

## 3. Isimemo sokwenza izethulo

Abantu abanentshisekelo bayamenywa ukuba benze izethulo lungakadluli usuku mhla **zingu 05 ku Mandulo 2017** ngaphambi **kwehora lesine ntambama**. Izethulo kufanele zibhalwe futhi zibe nale mininingwane elandelayo:

- a) Igama lomfakisicelo izethulo eziqondene naye;
- b) Izizathu izethulo ezenziwa ngaphansi kwazo;
- lgama, ikheli kanye nenombolo yocingo yomuntu oletha izethulo; kanye;
- Nokubalula ukuthi umuntu owenza izethulo ufisa ukwenza izethulo ngomlomo uma iBhodi isilalela isicelo.

Noma iziphi izethulo ezingaluqukethe lonke lolu lwazi olubalulwe endimeni 3 ngenhla zizothathwa ngokuthi azikaze zethulwe kwiBhodi futhi iBhodi angeke izicubungule.

## Izethulo kufanele zithunyelwe ku:

The Chief Executive Officer KwaZulu-Natal Gaming and Betting Board Private Bag X9102 PIETERMARITZBURG 3200

noma zithunyelwe ngesikhahlamezi kulezi nombolo: (033) 3427853.



**REGION: ALL** 

LGKZNG13-2017-JUL

**Application Number: APP0039244** 

Applicant: GB HLONGWANE ID NO. 7309265599082

**Association:** CATOR-MANOR TAXI ASSOCIATION

4)

2220 MAYVILLE DURBAN

KWA ZULU NATAL

**Applicant Address:** 

Existing Licence Holder: NOT APPLICABLE 5)

**ID NO. NOT APPLICABLE** 

6) **Existing Licence Holder Address:** 

Gazette Number: LGKZNG13-2017-JUL

NOT APPLICABLE

Type of application: ADD AUTHORISATIONS/ROUTES 8) Operating Licence Number: LKNKZN0152522

Vehicle Type: NOT AVAILABLE 1 X 15 (SEATED) + 0 (STANDING)

11) Region: DURBAN CENTRAL

CATO MANOR TO PINETOWN

FROM DUNBAR TAXI RANK NO. 70 IN CATO MANOR RIGHT TO WIGGENS ROAD, LEFT TO BELLAIR ROAD, LEFT TO JAN SMUTHS AVENUE, LEFT TO ST JOHN AVENUE, RIGHT TO JOSIAH GUMEDE, SET DOWN PASSENGERS, LEFT TO MOODIE STREET, RIGHT TO HILL STREET TAXI RANK.

RETURN ROUTE

FROM HILL STREET TAXI RANK, RIGHT TO MOODIE STREET, LEFT TO CHAPEL STREET, RIGHT TO CROMPTON ROAD INTO M13, OFF-RAMP TO M13, OFF-RAMP TO SPINE ROAD, RIGHT TO ST JAMES AVENUE, LEFT TO DUNBAR ROAD AND PROCEED TO RANK NO. 70 IN CATO MANOR.

12.2 CATO MANOR TO ALBERT LUTHULI HOSPITAL



LGKZNG13-2017-JUL **REGION: ALL** 

**Application Number: APP0039250** 

3) Applicant: B NGIDI ID NO. 6106235522082

**Association:** CATOR-MANOR TAXI ASSOCIATION

2) Gazette Number: LGKZNG13-2017-JUL

4) Applicant Address: 189 GLEN ROAD **MONTCLAIR DURBAN** KWA-ZULU NATAL 4004

5) Existing Licence Holder: NOT APPLICABLE

**ID NO. NOT APPLICABLE** 

**Existing Licence Holder Address:** 6)

NOT APPLICABLE

Type of application: ADD AUTHORISATIONS/ROUTES 7)

**Operating Licence Number:** 8)

LGKZN1303000706

Vehicle Type: MINIBUS

10) 1 X 15 (SEATED) + 0 (STANDING)

11) Region: DURBAN CENTRAL

12.1 CATO MANOR TO PINETOWN

> FROM DUNBAR TAXI RANK NO. 70 IN CATO MANOR RIGHT TO WIGGENS ROAD, LEFT TO BELLAIR ROAD, LEFT TO JAN SMUTHS AVENUE, LEFT TO ST JOHN AVENUE, RIGHT TO JOSIAH GUMEDE, SET DOWN PASSENGERS, LEFT TO MOODIE STREET, RIGHT TO HILL STREET TAXI RANK.

**RETURN ROUTE** 

FROM HILL STREET TAXI RANK, RIGHT TO MOODIE STREET, LEFT TO CHAPEL STREET, RIGHT TO CROMPTON ROAD INTO M13, OFF-RAMP TO M13, OFF-RAMP TO SPINE ROAD, RIGHT TO ST JAMES AVENUE, LEFT TO DUNBAR ROAD AND PROCEED TO RANK NO. 70 IN CATO MANOR.

12.2 CATO MANOR TO ALBERT LUTHULI HOSPITAL



LGKZNG13-2017-JUL **REGION: ALL** 

**Application Number: APP0039253** 

Applicant: KS KHOZA ID NO. 6203105595080

3)

Association: CATOR-MANOR TAXI ASSOCIATION

2) Gazette Number: LGKZNG13-2017-JUL

4) **Applicant Address:** 26 TOOHEY CLOSE **MAYVILLE DURBAN** KWA-ZULU NATAL

4090

5) Existing Licence Holder: NOT APPLICABLE

**ID NO. NOT APPLICABLE** 

**Existing Licence Holder Address:** 6)

NOT APPLICABLE

Type of application: ADD AUTHORISATIONS/ROUTES 7)

**Operating Licence Number:** 8) LGKZN1303000612

Vehicle Type: NOT AVAILABLE

10) 1 X 15 (SEATED) + 0 (STANDING)

11) Region: DURBAN CENTRAL

12.1 CATO MANOR TO PINETOWN

> FROM DUNBAR TAXI RANK NO. 70 IN CATO MANOR RIGHT TO WIGGENS ROAD, LEFT TO BELLAIR ROAD, LEFT TO JAN SMUTHS AVENUE, LEFT TO ST JOHN AVENUE, RIGHT TO JOSIAH GUMEDE, SET DOWN PASSENGERS, LEFT TO MOODIE STREET, RIGHT TO HILL STREET TAXI RANK.

RETURN ROUTE

FROM HILL STREET TAXI RANK, RIGHT TO MOODIE STREET, LEFT TO CHAPEL STREET, RIGHT TO CROMPTON ROAD INTO M13, OFF-RAMP TO M13, OFF-RAMP TO SPINE ROAD, RIGHT TO ST JAMES AVENUE, LEFT TO DUNBAR ROAD AND PROCEED TO RANK NO. 70 IN CATO MANOR.

12.2 CATO MANOR TO ALBERT LUTHULI HOSPITAL



LGKZNG13-2017-JUL

**REGION: ALL** 

**Application Number: APP0039256** 

3) Applicant: ZW MHLONGO ID NO. 6910275399081

Association: CATOR-MANOR TAXI ASSOCIATION

2) Gazette Number: LGKZNG13-2017-JUL

4) Applicant Address: L 854 MSHIZA ROAD KWAMASHU DURBAN **KWAZULU NATAL** KWA-ZULU NATAL

4360

5) Existing Licence Holder: NOT APPLICABLE

**ID NO. NOT APPLICABLE** 

6) **Existing Licence Holder Address:** 

NOT APPLICABLE

Type of application: ADD AUTHORISATIONS/ROUTES 7)

**Operating Licence Number:** 8)

LGKZN1303000103

Vehicle Type: NOT AVAILABLE

10) 1 X 14 (SEATED) + 0 (STANDING)

11) Region: DURBAN CENTRAL

12.1 CATO MANOR TO ALBERT LUTHULI HOSPITAL

> FROM DUNBAR TAXI RANK NO 70 IN CATO MANOR INTO SUNDERLAND ROAD, RIGHT TO HOPEWELL ROAD, RIGHT TO LEY ROAD, LEFT TO BOWOOD CRESCENT, LEFT TO REDMOR ROAD, RIGHT TO BOWOOD CRESCENT, LEFT TO UPHILL ROAD, LEFT TO UMKHUMBANE DRIVE, RIGHT TO ZWELABASHA ROAD AND RETURN ON ZWELABASHA ROAD, RIGHT TO UMKHUMBANE DRIVE, RIGHT TO TUTU MNGADI CIRCLE, RIGHT TO UMKHUMBANE DRIVE AND RETURN ON UMKHUBANE DRIVE, LEFT TO RIDGEVIEW ROAD, RIGHT TO RUSSEL MNGOMEZULU AND RETURN ON RUSSEL MNGOMEZULU, LEFT TO RIDGEVIEW ROAD, LEFT TO BOTHI DLADLA ROAD, RETURN ON THE CIRCLE OF BOTHI DLADLA ROAD, LEFT TO RIDGEVIEW ROAD, RIGHT TO SUNDERLAND ROAD, RIGHT TO BRAMCOTE ROAD, RIGHT TO SUNDERLAND ROAD, LEFT TO AUM ROAD, RIGHT TO BOWOOD CRESCENT, RIGHT TO GRANBY PLACE, RETURN ON THE CIRCLE OF GRANBY CRESCENT, LEFT TO BOWOOD ROAD, LEFT TO AUM ROAD, LEFT TO SUNDERLAND, RIGHT TO BOOTH ROAD, RIGHT TO BELLAIR ROAD, LEFT TO NIGELA ROAD TO ALBERT LUTHULI TAXI RANK AND RETURN ON THE SAME ROUTE.

#### 12.2 CATO MANOR TO PINETOWN

FROM DUNBAR TAXI RANK NO. 70 IN CATO MANOR RIGHT TO WIGGENS ROAD, LEFT TO BELLAIR ROAD, LEFT TO JAN SMUTHS AVENUE, LEFT TO ST JOHN AVENUE, RIGHT TO JOSIAH GUMEDE, SET DOWN PASSENGERS, LEFT TO MOODIE STREET, RIGHT TO HILL STREET TAXI RANK.

## RETURN ROUTE

FROM HILL STREET TAXI RANK, RIGHT TO MOODIE STREET, LEFT TO CHAPEL STREET, RIGHT TO CROMPTON ROAD INTO M13, OFF-RAMP TO M13, OFF-RAMP TO SPINE ROAD, RIGHT TO ST JAMES AVENUE, LEFT TO DUNBAR ROAD AND PROCEED TO RANK NO. 70 IN CATO MANOR.



LGKZNG13-2017-JUL **REGION: ALL** 

**Application Number: APP0039259** 

3) Applicant: KS KHOZA ID NO. 6203105595080

Association: CATOR-MANOR TAXI ASSOCIATION

2) Gazette Number: LGKZNG13-2017-JUL

4) **Applicant Address:** 26 TOOHEY CLOSE **MAYVILLE DURBAN** KWA-ZULU NATAL

4090

5) Existing Licence Holder: NOT APPLICABLE

**ID NO. NOT APPLICABLE** 

**Existing Licence Holder Address:** 6)

NOT APPLICABLE

Type of application: ADD AUTHORISATIONS/ROUTES 7)

**Operating Licence Number:** 8)

LGKZN1303000611

Vehicle Type: MINIBUS

10) 1 X 15 (SEATED) + 0 (STANDING)

11) Region: DURBAN CENTRAL

12.1 CATO MANOR TO PINETOWN

> FROM DUNBAR TAXI RANK NO. 70 IN CATO MANOR RIGHT TO WIGGENS ROAD, LEFT TO BELLAIR ROAD, LEFT TO JAN SMUTHS AVENUE, LEFT TO ST JOHN AVENUE, RIGHT TO JOSIAH GUMEDE, SET DOWN PASSENGERS, LEFT TO MOODIE STREET, RIGHT TO HILL STREET TAXI RANK.

RETURN ROUTE

FROM HILL STREET TAXI RANK, RIGHT TO MOODIE STREET, LEFT TO CHAPEL STREET, RIGHT TO CROMPTON ROAD INTO M13, OFF-RAMP TO M13, OFF-RAMP TO SPINE ROAD, RIGHT TO ST JAMES AVENUE, LEFT TO DUNBAR ROAD AND PROCEED TO RANK NO. 70 IN CATO MANOR.

12.2 CATO MANOR TO ALBERT LUTHULI HOSPITAL



LGKZNG13-2017-JUL **REGION: ALL** 

Application Number: APP0048390

3) **Applicant: ME ZULU** ID NO. 5401245433086

Association: VRYHEID TAXI ASSOCIATION

2) Gazette Number: LGKZNG13-2017-JUL

4) Applicant Address: P O BOX 9511 **VRYHEID** KWAZULU-NATAL

Existing Licence Holder: NOT APPLICABLE 5)

**ID NO. NOT APPLICABLE** 

Vehicle Type: NOT AVAILABLE

**Existing Licence Holder Address:** NOT APPLICABLE 6)

**Operating Licence Number: LKNKZN017798** 

Type of application: ADD AUTHORISATIONS/ROUTES 7) 8)

> 10) 1 X 15 (SEATED) + 0 (STANDING)

11) Region: ZULULAND

12.1 FROM VRYHEID PLAZA TAXI RANK TURN LEFT TO KERK STREET, KERK BECOMES STRETCH CRESCENT, LEFT TO R 69, LEFT TO P 34/4 BECOMES MARSHALK STREET, BECOMES HOOG STREET, TURN RIGHT TO R 33, PASS PAUL PIETERSBURG, AND CONTINUE ALONG R 33, TURN LEFT TO N 2, BECOMES CHURCH STREET WHEN ENTERING PIET RETIEF, OFF RAMP AND TURN LEFT TO BRAND STREET AND TURN RIGHT TO PIET RETIEF TAXI RANK AND RETURN ON THE SAME ROUTE. ALTERNATIVE ROUTE



LGKZNG13-2017-JUL **REGION: ALL** 

Application Number: APP0048391

3) Applicant: NE MLAMBO **ID NO.** 4607070609084

Association: VRYHEID TAXI ASSOCIATION

2) Gazette Number: LGKZNG13-2017-JUL

4) **Applicant Address:** P O BOX 1086 **VRYHEID** KWAZULU NATAL

Existing Licence Holder: NOT APPLICABLE 5)

**ID NO. NOT APPLICABLE** 

**Existing Licence Holder Address:** 6)

**NOT APPLICABLE** 

Type of application: ADD AUTHORISATIONS/ROUTES 7)

Vehicle Type: MINIBUS

**Operating Licence Number:** 8)

LGKZN0803000038

10) 1 X 15 (SEATED) + 0 (STANDING)

11) Region: ZULULAND

12.1 FROM VRYHEID PLAZA TAXI RANK TURN LEFT TO KERK STREET, KERK BECOMES STRETCH CRESCENT, LEFT TO R 69, LEFT TO P 34/4 BECOMES MARSHALK STREET, BECOMES HOOG STREET, TURN RIGHT TO R 33, PASS PAUL PIETERSBURG, AND CONTINUE ALONG R 33, TURN LEFT TO N 2, BECOMES CHURCH STREET WHEN ENTERING PIET RETIEF, OFF RAMP AND TURN LEFT TO BRAND STREET AND TURN RIGHT TO PIET RETIEF TAXI RANK AND RETURN ON THE SAME ROUTE. ALTERNATIVE ROUTE



LGKZNG13-2017-JUL **REGION: ALL** 

**Application Number: APP0048414** 

3) Applicant: SJ ZULU **ID NO.** 7006076006089

Association: VRYHEID TAXI ASSOCIATION

2) Gazette Number: LGKZNG13-2017-JUL

4) Applicant Address: P.O. BOX 2119 **VRYHEID** KWAZULU-NATAL

Existing Licence Holder: NOT APPLICABLE 5)

**ID NO. NOT APPLICABLE** 

**Existing Licence Holder Address:** NOT APPLICABLE 6)

Type of application: ADD AUTHORISATIONS/ROUTES 7)

Vehicle Type: MINIBUS

**Operating Licence Number:** 8) LGKZN0803000200

10) 1 X 15 (SEATED) + 0 (STANDING)

11) Region: ZULULAND

12.1 FROM VRYHEID PLAZA TAXI RANK TURN LEFT TO KERK STREET, KERK BECOMES STRETCH CRESCENT, LEFT TO R 69, LEFT TO P 34/4 BECOMES MARSHALK STREET, BECOMES HOOG STREET, TURN RIGHT TO R 33, PASS PAUL PIETERSBURG, AND CONTINUE ALONG R 33, TURN LEFT TO N 2, BECOMES CHURCH STREET WHEN ENTERING PIET RETIEF, OFF RAMP AND TURN LEFT TO BRAND STREET AND TURN RIGHT TO PIET RETIEF TAXI RANK AND RETURN ON THE SAME ROUTE. ALTERNATIVE ROUTE



LGKZNG13-2017-JUL

**REGION: ALL** 

Application Number: APP0048421

3) Applicant: ME MNCUBE ID NO. 5610155755086

Association: VRYHEID TAXI ASSOCIATION

2) Gazette Number: LGKZNG13-2017-JUL

4) **Applicant Address:** P O BOX 2965 **VRYHEID** 

KWAZULU NATAL

Existing Licence Holder: NOT APPLICABLE 5)

**ID NO. NOT APPLICABLE** 

Vehicle Type: MINIBUS

**Existing Licence Holder Address:** 6)

**NOT APPLICABLE** 

Type of application: ADD AUTHORISATIONS/ROUTES 7)

**Operating Licence Number:** 8)

LGKZN0803000114

10) 1 X 15 (SEATED) + 0 (STANDING)

11) Region: ZULULAND

12.1 FROM VRYHEID PLAZA TAXI RANK TURN LEFT TO KERK STREET, KERK BECOMES STRETCH CRESCENT, LEFT TO R 69, LEFT TO P 34/4 BECOMES MARSHALK STREET, BECOMES HOOG STREET, TURN RIGHT TO R 33, PASS PAUL PIETERSBURG, AND CONTINUE ALONG R 33, TURN LEFT TO N 2, BECOMES CHURCH STREET WHEN ENTERING PIET RETIEF, OFF RAMP AND TURN LEFT TO BRAND STREET AND TURN RIGHT TO PIET RETIEF TAXI RANK AND RETURN ON THE SAME ROUTE. ALTERNATIVE ROUTE



**REGION: ALL** 

LGKZNG13-2017-JUL

**Application Number: APP0048461** 

3) Applicant: LJ ZWANE ID NO. 5908160577085

Association: VRYHEID TAXI ASSOCIATION

Existing Licence Holder: NOT APPLICABLE 5)

7) Type of application: ADD AUTHORISATIONS/ROUTES

Vehicle Type: MINIBUS 9)

11) Region: ZULULAND

**ID NO. NOT APPLICABLE** 

NOT APPLICABLE

**Operating Licence Number:** 8) LGKZN0803000342

1 X 15 (SEATED) + 0 (STANDING) 10)

12.1 FROM VRYHEID PLAZA TAXI RANK TURN LEFT TO KERK STREET, KERK BECOMES STRETCH CRESCENT, LEFT TO R 69, LEFT TO P 34/4 BECOMES MARSHALK STREET, BECOMES HOOG STREET, TURN RIGHT TO R 33, PASS PAUL PIETERSBURG, AND CONTINUE ALONG R 33, TURN LEFT TO N 2, BECOMES CHURCH STREET WHEN ENTERING PIET RETIEF, OFF RAMP AND TURN LEFT TO BRAND STREET AND TURN RIGHT TO PIET RETIEF TAXI RANK AND RETURN ON THE SAME ROUTE. ALTERNATIVE ROUTE

FROM VRYHEID TAXI RANK TURN RIGHT TO KERK STREET, RIGHT TO EMMETT STREET, BECOMES R 33, LEFT TO MARSHALK STREET, BECOMES HOOG STREET, RIGHT TO R 33, PASS PAUL PIETERSBURG, LEFT TO N 2, BECOMES CHURCH STREET WHEN ENTERING PIET RETIEF, OFF RAMP AND TURN LEFT TO BRAND STREET, AND TURN RIGHT TO PIET RETIEF TAXI RANK AND RETURN ON THE SAME ROUTE.

4) **Applicant Address:** 

PO BOX 2259 **VRYHEID** KWAZULU-NATAL 3100

**Existing Licence Holder Address:** 



**REGION: ALL** 

LGKZNG13-2017-JUL

**Application Number: APP0048542** 

Applicant: N MAGAGULA **ID NO.** 5001035499089

3)

Association: VRYHEID TAXI ASSOCIATION

2) Gazette Number: LGKZNG13-2017-JUL

4) **Applicant Address:** PO BOX 1548 **VRYHEID** 

3100

Existing Licence Holder: NOT APPLICABLE

**ID NO. NOT APPLICABLE** 

**Existing Licence Holder Address:** 

NOT APPLICABLE

7) Type of application: ADD AUTHORISATIONS/ROUTES

**Operating Licence Number:** 8) LGKZN0802000001

Vehicle Type: MINIBUS 9)

1 X 15 (SEATED) + 0 (STANDING) 10)

11) Region: ZULULAND

12.1 FROM VRYHEID PLAZA TAXI RANK TURN LEFT TO KERK STREET, KERK BECOMES STRETCH CRESCENT, LEFT TO R 69, LEFT TO P 34/4 BECOMES MARSHALK STREET, BECOMES HOOG STREET, TURN RIGHT TO R 33, PASS PAUL PIETERSBURG, AND CONTINUE ALONG R 33, TURN LEFT TO N 2, BECOMES CHURCH STREET WHEN ENTERING PIET RETIEF, OFF RAMP AND TURN LEFT TO BRAND STREET AND TURN RIGHT TO PIET RETIEF TAXI RANK AND RETURN ON THE SAME ROUTE. ALTERNATIVE ROUTE



LGKZNG13-2017-JUL **REGION: ALL** 

**Application Number: APP0048551** 

3) Applicant: LM NKOSI **ID NO.** 5602155543083

Association: VRYHEID TAXI ASSOCIATION

2) Gazette Number: LGKZNG13-2017-JUL

4) Applicant Address: P O BOX 1548 **VRYHEID** KWAZULU NATAL

Existing Licence Holder: NOT APPLICABLE 5)

**ID NO. NOT APPLICABLE** 

**Existing Licence Holder Address:** NOT APPLICABLE 6)

Type of application: ADD AUTHORISATIONS/ROUTES 7)

Vehicle Type: NOT AVAILABLE

**Operating Licence Number:** 8)

LGKZN0803000871

10) 1 X 15 (SEATED) + 0 (STANDING)

11) Region: ZULULAND

12.1 FROM VRYHEID PLAZA TAXI RANK TURN LEFT TO KERK STREET, KERK BECOMES STRETCH CRESCENT, LEFT TO R 69, LEFT TO P 34/4 BECOMES MARSHALK STREET, BECOMES HOOG STREET, TURN RIGHT TO R 33, PASS PAUL PIETERSBURG, AND CONTINUE ALONG R 33, TURN LEFT TO N 2, BECOMES CHURCH STREET WHEN ENTERING PIET RETIEF, OFF RAMP AND TURN LEFT TO BRAND STREET AND TURN RIGHT TO PIET RETIEF TAXI RANK AND RETURN ON THE SAME ROUTE. ALTERNATIVE ROUTE



LGKZNG13-2017-JUL REGION: ALL

1) Application Number: APP0048556

3) Applicant: MA NTOMBELA ID NO. 5507165580084

Association: VRYHEID TAXI ASSOCIATION

2) Gazette Number: LGKZNG13-2017-JUL

4) Applicant Address: P O BOX 653 VRYHEID

. . . .

5) Existing Licence Holder: NOT APPLICABLE

**ID NO.** NOT APPLICABLE

6) Existing Licence Holder Address:

NOT APPLICABLE

KWAZULU NATAL

7) Type of application: ADD AUTHORISATIONS/ROUTES

Type of application. ABB No HIGHORITONOMOGNEOUTED

9) Vehicle Type: MIDIBUS

8) Operating Licence Number:

LGKZN0803000541

**10)** 1 X 21 (SEATED) + 0 (STANDING)

11) Region: ZULULAND

12.1 FROM VRYHEID PLAZA TAXI RANK TURN LEFT TO KERK STREET, KERK BECOMES STRETCH CRESCENT, LEFT TO R 69, LEFT TO P 34/4 BECOMES MARSHALK STREET, BECOMES HOOG STREET, TURN RIGHT TO R 33, PASS PAUL PIETERSBURG, AND CONTINUE ALONG R 33, TURN LEFT TO N 2, BECOMES CHURCH STREET WHEN ENTERING PIET RETIEF, OFF RAMP AND TURN LEFT TO BRAND STREET AND TURN RIGHT TO PIET RETIEF TAXI RANK AND RETURN ON THE SAME ROUTE. ALTERNATIVE ROUTE



LGKZNG13-2017-JUL

**REGION: ALL** 

**Application Number: APP0048598** 

3) Applicant: LM NKOSI **ID NO.** 5602155543083

Association: VRYHEID TAXI ASSOCIATION

2) Gazette Number: LGKZNG13-2017-JUL

4) Applicant Address: P O BOX 1548 **VRYHEID** KWAZULU NATAL

Existing Licence Holder: NOT APPLICABLE 5)

**ID NO. NOT APPLICABLE** 

**Existing Licence Holder Address:** NOT APPLICABLE 6)

Type of application: ADD AUTHORISATIONS/ROUTES 7)

Vehicle Type: MINIBUS

LGKZN0803000489 10) 1 X 15 (SEATED) + 0 (STANDING)

**Operating Licence Number:** 

11) Region: ZULULAND

12.1 FROM VRYHEID PLAZA TAXI RANK TURN LEFT TO KERK STREET, KERK BECOMES STRETCH CRESCENT, LEFT TO R 69, LEFT TO P 34/4 BECOMES MARSHALK STREET, BECOMES HOOG STREET, TURN RIGHT TO R 33, PASS PAUL PIETERSBURG, AND CONTINUE ALONG R 33, TURN LEFT TO N 2, BECOMES CHURCH STREET WHEN ENTERING PIET RETIEF, OFF RAMP AND TURN LEFT TO BRAND STREET AND TURN RIGHT TO PIET RETIEF TAXI RANK AND RETURN ON THE SAME ROUTE. ALTERNATIVE ROUTE

FROM VRYHEID TAXI RANK TURN RIGHT TO KERK STREET, RIGHT TO EMMETT STREET, BECOMES R 33, LEFT TO MARSHALK STREET, BECOMES HOOG STREET, RIGHT TO R 33, PASS PAUL PIETERSBURG, LEFT TO N 2, BECOMES CHURCH STREET WHEN ENTERING PIET RETIEF, OFF RAMP AND TURN LEFT TO BRAND STREET, AND TURN RIGHT TO PIET RETIEF TAXI RANK AND RETURN ON THE SAME ROUTE.

8)



LGKZNG13-2017-JUL

**REGION: ALL** 

**Application Number: APP0048670** 

3) Applicant: TB DLAMINI ID NO. 7208125686081

Association: INANDA-CROSSROADS TAXI

ASSOCIATION

5) Existing Licence Holder: NOT APPLICABLE

**ID NO. NOT APPLICABLE** 

Gazette Number: LGKZNG13-2017-JUL 2)

4) Applicant Address: 123 LINNET ROAD WOODHAVEN PARK **MONTCLAIR** KWAZULU NATAL 4006

**Existing Licence Holder Address:** 6)

NOT APPLICABLE

Type of application: ADD AUTHORISATIONS/ROUTES 7)

Vehicle Type: MINIBUS 11) Region: GREATER NORTH

**Operating Licence Number:** 8) LGKZN1403000656

10) 1 X 15 (SEATED) + 0 (STANDING)

#### EMTSHEBHENI TO KWAMASHU TAXI RANK 12.1

FROM EMTSHEBHENI TAXI RANK INTO M25 (CURNICK NDLOVU HIGHWAY) PICK UPMPASSENGERS, LEFT TO 108818 PICK UP PASSSENGERS, RIGHT TO 108466 PICK UP PASSENGERS, THEN LEFT TO CURNICK NDLOVU HIGHWAY PICK UP PASSENGERS, LEFT TO NTOMBI BIKO STREET PICK UP PASSENGERS, LEFT TO XOLANI MNGADI AVENUE PICK UP PASSENGERS, LEFT TO NTOMBI STREET, LEFT TO M25, LEFT TO INDUSTRIAL PARK ROAD SET DOWN PASSENGERS, RIGHT TO ABERDARE DRIVE SET DOWN PASSENGERS, INTO HUNSLET DRIVE, JOIN MALANDELA ROAD, RIGHT TO KWAMASHU CROSSROADS TAXI RANK AND RETURN ON THE SAME ROUTE.

12.2 EMTSHEBHENI TO KWA MASHU HOSTEL

> FROM EMTSHEBHENI TAXI RANK INTO M25 (CURNICK NDLOVU HIGHWAY) PICK UP PASSENGERS, LEFT TO 108818 PICK UP PASSENGERS, RIGHT TO 108466 PICK UP PASSENGERS, LEFT TO CURNICK NDLOVU HIGHWAY PICK UP PASSENGERS, LEFT TO NTOMBI BIKO STREET PICK UP PASSENGERS LEFT TO XOLANI MNGADI AVENUE PICK UP PASSENGERS, LEFT TO NTOMBI STREET, LEFT TO M25 PICK UP AND SET DOWN PASSENGERS, LEFT TO MALANDELA ROAD SET DOWN PASSENGERS, JOIN MUSA ROAD SET DOWN PASSENGERS, LEFT TO JABULA ROAD, JOIN NTOKOZO ROAD INTO KWAMASHU HOSTEL AND RETURN ON THE SAME ROUTE.

#### 12.3 EMTSHEBHENI TO MOUNT EDGECOMBE

FROM EMTSHEBHENI TAXI RANK INTO M25 (CURNICK NDLOVU HIGHWAY) PICK UP PASSENGERS LEFT TO 108818 PICK UP PASSENGERS, RIGHT TO 108466 PICK UP PASSENGERS, LEFT TO CURNICK NDLOVU HIGHWAY PICK UP PASSENGERS, LEFT TO NTOMBI BIKO STREET PICK UP PASSENGERS, LEFT TO XOLANI MNGADI AVENUE PICK UP PASSENGERS, LEFT TO NTOMBI STREET, LEFT TO M25, TO R102, PASS WHITEHOUSE, RIGHT TO SIPHOSETHU ROAD SET DOWN PASSENGERS, LEFT TO HILLHEAD DRIVE SET DOWN PASSENGERS TO GOLF COURSE DRIVE, LEFT TO SIPHOSETHU ROAD SET DOWN PASSENGERS, BACK TO R102, INTO N103 ON STREET TAXI RANK AND RETURN ON THE SAME ROUTE.

#### 12.4 EMTSHEBHENI TO PHOENIX PLAZA

FROM EMTSHEBHENI TAXI RANK INTO M25 (CURNICK NDLOVU HIGHWAY) PICK UP PASSENGERS, LEFT TO 108818 PICK UP PASSENGERS, RIGHT TO 108466 PICK UP PASSENGERS, LEFT TO CURNICK NDLOVU HIGHWAY PICK UP PASSENGERS, LEFT TO NTOMBI BIKO STREET PICK UP PASSENGERS LEFT TO XOLANI MNGADI AVENUE PICK UP PASSENGERS, RIGHT TO JUBA BLOSE STREET PICK UP PASSENGERS, RIGHT TO PAT MARSHALL STREET, RIGHT TO FERN DRIVE, RIGHT TO FARNHAM DRIVE SET DOWN PASSENGERS, LEFT TO LENHAM DRIVE, LEFT TO PHOENIX HIGHWAY, RIGHT TO PARTHENON STREET, LEFT TO PANDORA STREET TO RANK 470 - 479 AND RETURN ON THE SAME ROUTE.



LGKZNG13-2017-JUL REGION: ALL

1) Application Number: APP0048671

 Applicant: TB DLAMINI ID NO. 7208125686081

Association: INANDA-CROSSROADS TAXI

ASSOCIATION

5) Existing Licence Holder: NOT APPLICABLE

**ID NO. NOT APPLICABLE** 

2) Gazette Number: LGKZNG13-2017-JUL

4) Applicant Address: 123 LINNET ROAD WOODHAVEN PARK MONTCLAIR KWAZULU NATAL 4006

6) Existing Licence Holder Address: NOT APPLICABLE

7) Type of application: ADD AUTHORISATIONS/ROUTES

9) Vehicle Type: MINIBUS11) Region: GREATER NORTH

8) Operating Licence Number: LGKZN1403000222

**10)** 1 X 15 (SEATED) + 0 (STANDING)

## 12.1 EMTSHEBHENI TO KWAMASHU TAXI RANK

FROM EMTSHEBHENI TAXI RANK INTO M25 (CURNICK NDLOVU HIGHWAY) PICK UPMPASSENGERS, LEFT TO 108818 PICK UP PASSENGERS, RIGHT TO 108466 PICK UP PASSENGERS, THEN LEFT TO CURNICK NDLOVU HIGHWAY PICK UP PASSENGERS, LEFT TO NTOMBI BIKO STREET PICK UP PASSENGERS, LEFT TO XOLANI MNGADI AVENUE PICK UP PASSENGERS, LEFT TO NTOMBI STREET, LEFT TO M25, LEFT TO INDUSTRIAL PARK ROAD SET DOWN PASSENGERS, RIGHT TO ABERDARE DRIVE SET DOWN PASSENGERS, INTO HUNSLET DRIVE, JOIN MALANDELA ROAD, RIGHT TO KWAMASHU CROSSROADS TAXI RANK AND RETURN ON THE SAME ROUTE.

12.2 EMTSHEBHENI TO KWA MASHU HOSTEL

FROM EMTSHEBHENI TAXI RANK INTO M25 (CURNICK NDLOVU HIGHWAY) PICK UP PASSENGERS, LEFT TO 108818 PICK UP PASSENGERS, RIGHT TO 108466 PICK UP PASSENGERS, LEFT TO CURNICK NDLOVU HIGHWAY PICK UP PASSENGERS, LEFT TO NTOMBI BIKO STREET PICK UP PASSENGERS, LEFT TO XOLANI MNGADI AVENUE PICK UP PASSENGERS, LEFT TO NTOMBI STREET, LEFT TO M25 PICK UP AND SET DOWN PASSENGERS, LEFT TO MALANDELA ROAD SET DOWN PASSENGERS, JOIN MUSA ROAD SET DOWN PASSENGERS, LEFT TO JABULA ROAD, JOIN NTOKOZO ROAD INTO KWAMASHU HOSTEL AND RETURN ON THE SAME ROUTE.

## 12.3 EMTSHEBHENI TO MOUNT EDGECOMBE

FROM EMTSHEBHENI TAXI RANK INTO M25 (CURNICK NDLOVU HIGHWAY) PICK UP PASSENGERS LEFT TO 108818 PICK UP PASSENGERS, RIGHT TO 108466 PICK UP PASSENGERS, LEFT TO CURNICK NDLOVU HIGHWAY PICK UP PASSENGERS, LEFT TO NTOMBI BIKO STREET PICK UP PASSENGERS, LEFT TO XOLANI MNGADI AVENUE PICK UP PASSENGERS, LEFT TO NTOMBI STREET, LEFT TO M25, TO R102, PASS WHITEHOUSE, RIGHT TO SIPHOSETHU ROAD SET DOWN PASSENGERS, LEFT TO HILLHEAD DRIVE SET DOWN PASSENGERS TO GOLF COURSE DRIVE, LEFT TO SIPHOSETHU ROAD SET DOWN PASSENGERS, BACK TO R102, INTO N103 ON STREET TAXI RANK AND RETURN ON THE SAME ROUTE.

## 12.4 EMTSHEBHENI TO PHOENIX PLAZA

FROM EMTSHEBHENI TAXI RANK INTO M25 (CURNICK NDLOVU HIGHWAY) PICK UP PASSENGERS, LEFT TO 108818 PICK UP PASSENGERS, RIGHT TO 108466 PICK UP PASSENGERS, LEFT TO CURNICK NDLOVU HIGHWAY PICK UP PASSENGERS, LEFT TO NTOMBI BIKO STREET PICK UP PASSENGERS, LEFT TO XOLANI MNGADI AVENUE PICK UP PASSENGERS, RIGHT TO JUBA BLOSE STREET PICK UP PASSENGERS, RIGHT TO PAT MARSHALL STREET, RIGHT TO FERN DRIVE, RIGHT TO FARNHAM DRIVE SET DOWN PASSENGERS, LEFT TO LENHAM DRIVE, LEFT TO PHOENIX HIGHWAY, RIGHT TO PARTHENON STREET, LEFT TO PANDORA STREET TO RANK 470 – 479 AND RETURN ON THE SAME ROUTE.



LGKZNG13-2017-JUL REGION: ALL

1) Application Number: APP0048687

 Applicant: MTHEMBU BW ID NO. 7009145474080

Association: INANDA-CROSSROADS TAXI

**ASSOCIATION** 

5) Existing Licence Holder: NOT APPLICABLE

**ID NO. NOT APPLICABLE** 

2) Gazette Number: LGKZNG13-2017-JUL

4) Applicant Address: P O BOX 43013 INANDA DURBAN KWA-ZULU NATAL 4309

6) Existing Licence Holder Address:

NOT APPLICABLE

7) Type of application: ADD AUTHORISATIONS/ROUTES

9) Vehicle Type: MINIBUS11) Region: GREATER NORTH

8) Operating Licence Number: LGKZN1403000271

**10)** 1 X 15 (SEATED) + 0 (STANDING)

## 12.1 EMTSHEBHENI TO KWAMASHU TAXI RANK

FROM EMTSHEBHENI TAXI RANK INTO M25 (CURNICK NDLOVU HIGHWAY) PICK UPMPASSENGERS, LEFT TO 108818 PICK UP PASSENGERS, RIGHT TO 108466 PICK UP PASSENGERS, THEN LEFT TO CURNICK NDLOVU HIGHWAY PICK UP PASSENGERS, LEFT TO NTOMBI BIKO STREET PICK UP PASSENGERS, LEFT TO XOLANI MNGADI AVENUE PICK UP PASSENGERS, LEFT TO NTOMBI STREET, LEFT TO M25, LEFT TO INDUSTRIAL PARK ROAD SET DOWN PASSENGERS, RIGHT TO ABERDARE DRIVE SET DOWN PASSENGERS, INTO HUNSLET DRIVE, JOIN MALANDELA ROAD, RIGHT TO KWAMASHU CROSSROADS TAXI RANK AND RETURN ON THE SAME ROUTE.

12.2 EMTSHEBHENI TO KWA MASHU HOSTEL

FROM EMTSHEBHENI TAXI RANK INTO M25 (CURNICK NDLOVU HIGHWAY) PICK UP PASSENGERS, LEFT TO 108818 PICK UP PASSENGERS, RIGHT TO 108466 PICK UP PASSENGERS, LEFT TO CURNICK NDLOVU HIGHWAY PICK UP PASSENGERS, LEFT TO NTOMBI BIKO STREET PICK UP PASSENGERS, LEFT TO XOLANI MNGADI AVENUE PICK UP PASSENGERS, LEFT TO NTOMBI STREET, LEFT TO M25 PICK UP AND SET DOWN PASSENGERS, LEFT TO MALANDELA ROAD SET DOWN PASSENGERS, JOIN MUSA ROAD SET DOWN PASSENGERS, LEFT TO JABULA ROAD, JOIN NTOKOZO ROAD INTO KWAMASHU HOSTEL AND RETURN ON THE SAME ROUTE.

## 12.3 EMTSHEBHENI TO MOUNT EDGECOMBE

FROM EMTSHEBHENI TAXI RANK INTO M25 (CURNICK NDLOVU HIGHWAY) PICK UP PASSENGERS LEFT TO 108818 PICK UP PASSENGERS, RIGHT TO 108466 PICK UP PASSENGERS, LEFT TO CURNICK NDLOVU HIGHWAY PICK UP PASSENGERS, LEFT TO NTOMBI BIKO STREET PICK UP PASSENGERS, LEFT TO XOLANI MNGADI AVENUE PICK UP PASSENGERS, LEFT TO NTOMBI STREET, LEFT TO M25, TO R102, PASS WHITEHOUSE, RIGHT TO SIPHOSETHU ROAD SET DOWN PASSENGERS, LEFT TO HILLHEAD DRIVE SET DOWN PASSENGERS TO GOLF COURSE DRIVE, LEFT TO SIPHOSETHU ROAD SET DOWN PASSENGERS, BACK TO R102, INTO N103 ON STREET TAXI RANK AND RETURN ON THE SAME ROUTE.

## 12.4 EMTSHEBHENI TO PHOENIX PLAZA

FROM EMTSHEBHENI TAXI RANK INTO M25 (CURNICK NDLOVU HIGHWAY) PICK UP PASSENGERS, LEFT TO 108818 PICK UP PASSENGERS, RIGHT TO 108466 PICK UP PASSENGERS, LEFT TO CURNICK NDLOVU HIGHWAY PICK UP PASSENGERS, LEFT TO NTOMBI BIKO STREET PICK UP PASSENGERS, LEFT TO XOLANI MNGADI AVENUE PICK UP PASSENGERS, RIGHT TO JUBA BLOSE STREET PICK UP PASSENGERS, RIGHT TO PAT MARSHALL STREET, RIGHT TO FERN DRIVE, RIGHT TO FARNHAM DRIVE SET DOWN PASSENGERS, LEFT TO LENHAM DRIVE, LEFT TO PHOENIX HIGHWAY, RIGHT TO PARTHENON STREET, LEFT TO PANDORA STREET TO RANK 470 – 479 AND RETURN ON THE SAME ROUTE.



LGKZNG13-2017-JUL **REGION: ALL** 

**Application Number: APP0050691** 

Applicant: SN ZUMA ID NO. 5209125188088

Association: MKHONDENI TAXI OWNERS

ASSOCIATION

Gazette Number: LGKZNG13-2017-JUL 2)

4) Applicant Address: 236 MPAKDE STEET **SOBANTU PIETERMARTZBURG** KWA-ZULU NATAL

3201

8)

10)

5) Existing Licence Holder: NOT APPLICABLE

**ID NO. NOT APPLICABLE** 

6) **Existing Licence Holder Address:** 

NOT APPLICABLE

Type of application: NEW OPERATING LICENCE

Operating Licence Number: LKNKZN016013 1 X 14 (SEATED) + 0 (STANDING)

Vehicle Type: MINIBUS 11) Region: UMGUNGUNDLOVU

- INBOUND LINCOLN MEADE FREEDOM SQUARE PIETERMARITZBURG: FROM ORIGIN AT LINCOLN MEADE TERMINUS AT CORNER GRIMTHORP AND STAMFORD ROADS ALONG STAMFORD ROAD INTO MCPHRSON ROAD INTO DUNSBY ROAD INTO GRIMTHORPE ROAD LEFT INTO MURRAY ROAD INTO HESKETH DRIVE LEFT INTO NEW ENGLAND ROAD RIGHT INTO SURREY ROAD, INTO BOSCHOFF STREET INTO LONGMARKET STREET LEFT INTO RETIEF STREET LEFT INTO CHURCH STREET LEFT INTO OLD MARKET ROAD TO MARKET ROAD TO FREEDOM SQUARE TERMINUS. OUTBOUND: FROM FREEDOM SQUARE TERMINUS RIGHT INTO LONGMARKET STREET, LEFT INTO BOSCHOFF STREET
- 12.2 INBOUND: FROM ORIGIN AT MKHONDENI TERMINUS AT CORNER OF SHORTS RETREAT AND LESTER BROWN ROADS INTO SHORTS RETREATS ROAD LEFT INTO PORTLAND ROAD, LEFT INTO CB DOWNS ROAD RIGHT INTO MARKET ROAD INTO N3 LEFT INTO DURBAN ROAD, INTO COMMERCIAL ROAD, RIGHTINTO LONGMARKET STREET, LEFT INTO RETEIF STREET, LEFT INTO CHURCH STREET, LEFT INTO OLD MARKET STREET TO FREEDOM SQUARE TERMINUS. ALTERNATIVE INBOUND: SAME AS ABOVE TO N3, TO CHURCH STREET GREYTOWN ROAD OFF RAMPLEFT INTO CHURCH STREET LEFT INTO OLD MARKET STREET TO FREEDOM SQUARE TERMINUS.

OUTBOUND: FROM FREEDOM SQUARE TERMINUS INTO ARCHBELL STREET, LEFT INTOLOOP STREET, RIGHT INTO COMMERCIAL STREET, INTO DURBAN ROAD, LEFT INTO BLACKBURROW ROAD RIGHT INTO HESKETH DRIVE, RIGHT INTO FOXON ROAD, LEFT INTO VARLEY ROAD, RIGHT INTO MURRAY ROAD, LEFT INTO CB DOWNES ROAD, RIGHT INTO PORTLAND ROAD, RIGHT INTO SHORTS RETREATS ROAD TO MKHONDENI TERMINUS AT CORNER SHORTS RETREAT AND LESTER BROWN ROADS.

AND FOLLOW SAME ROUTE AS INBOUND ROUTE TO POINT OF ORIGIN AT LINCOLN MEADE TERMINUS.

12.3 INBOUND: FROM LYNFIELD PARK TERMINUS INTO OLD MAIN ROAD, INTO CB DOWNES ROAD LEFT INTO MARKET STREET LEFT INTO N3 DURBAN ROAD INTO COMMERCIAL ROAD LEFT INTO LONGMARKET STREET, LEFT INTO RETIEF STREET LEFT INTO CHURCH STREET LEFT INTO OLD MARKET STREET TO TERMINUS AT FREEDOM SQUARE.

OUTBOUND: FROM TERMINUS AT FREEDOM SQUARE INTO ARCHBELL STREET, RIGHT INTO LOOP STREET, LEFT INTO COMMERCIAL ROAD, INTO DURBAN ROAD, INTO N3. LEFT INTO MARKET STREET, RIGHT INTO CB DOWNES ROAD INTO OLD MAIN ROAD TO TERMINUS AT LYNFIELD PARK.



LGKZNG13-2017-JUL **REGION: ALL** 

**Application Number: APP0081611** 

Applicant: HM NDWALANE 3) ID NO. 5602045684089

Association: ZAMUKUKHANYA TAXI OWNERS

**ASSOCIATION** 

Gazette Number: LGKZNG13-2017-JUL 2)

4) Applicant Address: P.O BOX 74608 PORT SHEPSTONE KWAZULU NATAL

5) **Existing Licence Holder: NOT APPLICABLE** 

**ID NO. NOT APPLICABLE** 

6) **Existing Licence Holder Address:** NOT APPLICABLE

Type of application: ADD AUTHORISATIONS/ROUTES 7)

Vehicle Type: MINIBUS

**Operating Licence Number:** LGKZN1003000339

10) 1 X 15 (SEATED) + 0 (STANDING)

11) Region: UGU-OGWINI

12.1 MURCHISON (JESUS) TO PORT SHEPSTONE

> FROM MURCHISON TAXI RANK TURN LEFT INTO MAIN HARDING ROAD AND TURN LEFT INTO KWANGWABE PROCEEDING INTO JESUS LOCATION PICK AND DROP INTO SASTI ROAD AND TURN LEFT INTO DAIRY ROAD CROSS P464 INTO PROTEA ROAD THEN TURN LEFT INTO NELSON MANDELA DRIVE PICK AND DROP ALONG THE WAY TURN RIGHT INTO RYDER STREET ANOTHER RIGHT INTO DENNIS SHEPSTONE ROAD AND LEFT INTO CORNER STREET PROCEED AND TURN RIGHT INTO BAZLEY CROSS R102 AND TURN LEFT INTO SINCLAIR ROAD PICK AND DROP INTO ORIBI PLAZA THEN PROCEED INTO AIKEN STREET TURN LEFT ON NELSON MANDELA DRIVE THEN RIGHT INTO RYDER STREET PROCEED INTO PORT SHEPSTONE TAXI RANK AND RETURN BACK USING THE SAME ROUTES AS DESCRIBED.

8)

12.2 MURCHISON TO (MBOTSHA) TO PORT SHEPSTONE (ALTERNATIVE)

FROM MURCHISON TAXI RANK TURN LEFT INTO MAIN HARDING ROAD AND TURN RIGHT INTO D1014 PICK AND DROP PROCEED INTO MBOTSHA PASSING MGANKA AND TURN BACK INTO MAIN HARDING ROAD PROCEED INTO MARBURG TURN LEFT INTO NELSON MANDELA DRIVE AND PICK AND DROP ALONG THE WAY TURN RIGHT INTO RYDER STREET ANOTHER RIGHT INTO DENNIS SHEPSTONE ROAD AND LEFT INTO CORNER STREET PROCEED AND TURN RIGHT INTO BAZLEY CROSS R102 AND TURN LEFT INTO SINCLAIR ROAD PICK AND DROP INTO ORIBI PLAZA THEN PROCEED INTO AIKEN STREET TURN LEFT ON NELSON MANDELA DRIVE THEN RIGHT INTO RYDER STREET PROCEED INTO PORT SHEPSTONE TAXI RANK AND RETURN BACK USING THE SAME ROUTES AS DESCRIBED.

12.3 MURCHISON TO IZINGOLWENI.

MURCHISON TAXI RANK TURN RIGHT INTO MAIN HARDING ROAD AND PROCEED ALONG MAIN HARDING ROAD DROP ALONG THE WAY TURN LEFT INTO IZINGOLWENI AND RIGHT P284 IZINGOLWENI TAXI RANK. RETURN BACK WITH NO PASSENGER USING THE SAME ROUTES AS DESCRIBED.

12.4 MURCHISON TO PORT SHEPSTONE

> FROM MURCHISON TAXI RANK TURN LEFT INTO MAIN HARDING ROAD PICK AND DROP MAVESHE, CROSS ROADS, NKONKA, KWASTHOLE, KING, MASHEMBENI, GANYAZA, NDUNENI, NOBAMBA, JOJI, ABC, NGWABE, NYENYEZI, MERLEWOOD, MARBURG PROCEED ALONG TURN LEFT INTO NELSON MANDELA DRIVE PICK AND DROP ALONG THE WAY TURN RIGHT INTO RYDER STREET ANOTHER RIGHT INTO DENNIS SHEPSTONE ROAD AND LEFT INTO CORNER STREET PROCEED AND TURN RIGHT INTO BAZLEY CROSS R102 AND TURN LEFT INTO SINCLAIR ROAD PICK AND DROP INTO ORIBI PLAZA THEN PROCEED INTO AIKEN STREET TURN LEFT ON NELSON MANDELA DRIVE THEN RIGHT INTO RYDER STREET PORT SHEPSTONE TAXI RANK AND RETURN BACK USING THE SAME ROUTES AS DESCRIBED

WITH PASSENGERS.



GAZETTE LGKZNG13-2017-JUL REGION: ALL

## 12.5 MURCHISON (ILLOVO MILLS) TO PORT SHEPSTONE

FROM MURCHISON TAXI RANK LEFT INTO MAIN HARDING ROAD PROCEED INTO MARBURG PICK AND DROP TURN LEFT INTO LEFT INTO P464 PROCEED INTO ILLOVO MILLS AND TURN LEFT INTO PELICAN ROAD AND TURN RIGHT INTO ALBERSVILLE ROAD AND LEFT INTO MEMORIAL ROAD PROCEED INTO REYNOLDS STREET AND TURN RIGHT INTO NELSON MANDELA DRIVE PICK AND DROP ALONG THE WAY TURN RIGHT INTO RYDER STREET ANOTHER RIGHT INTO DENNIS SHEPSTONE ROAD AND LEFT INTO CORNER STREET PROCEED AND TURN RIGHT INTO BAZLEY CROSS R102 AND TURN LEFT INTO SINCLAIR ROAD PICK AND DROP INTO ORIBI PLAZA THEN PROCEED INTO AIKEN STREET TURN LEFT INTO -NELSON MANDELA DRIVE THEN RIGHT INTO RYDER STREET PROCEED INTO PORT SHEPSTONE TAXI RANK AND RETURN BACK USING THE SAME ROUTES AS DESCRIBED.

## **12.6** MURCHISON (MKHOLOMBE) TO PORT SHEPSTONE

FROM MURCHISON TAXI RANK TURN LEFT INTO MAIN HARDING ROAD AND TURN LEFT INTO MKHOLOMBE RETURN BACK INTO CROSS MAIN HARDING ROAD INTO PALM ROAD (MERLEWOOD) AND TURN RIGHT (UNKNOWN ROAD) BACK INTO MAIN HARDING ROAD PROCEED TO PASS MARBURG AND TURN LEFT INTO NELSON MANDELA DRIVE PICK AND DROP ALONG THE WAY TURN RIGHT INTO RYDER STREET ANOTHER RIGHT INTO DENNIS SHEPSTONE ROAD AND LEFT INTO CORNER STREET PROCEED AND TURN RIGHT INTO BAZLEY CROSS R102 AND TURN LEFT INTO SINCLAIR ROAD PICK AND DROP INTO ORIBI PLAZA THEN PROCEED INTO AIKEN STREET TURN LEFT ON NELSON MANDELA DRIVE THEN RIGHT INTO RYDER STREET PROCEED INTO PORT SHEPSTONE TAXI RANK AND RETURN BACK USING THE SAME ROUTES AS DESCRIBED.

#### 12.7 MURCHISON TO MARGATE

FROM MURCHISON TAXI RANK TURN LEFT INTO MAIN HARDING ROAD PROCEED AND TURN RIGHT INTO R620 (MARINE DRIVE) PICK AND DROP, UGU MUNICIPALITY, CRESTON COLLEGE, MCDONALD FARM, THE TYDES, TYNERS TURN RIGHT INTO P55 AND PROCEED INTO SOUTH COAST MALL AND TURN BACK INTO P55 TURN RIGHT INTO R102 MARINE DRIVE PROCEED INTO SHELLY BEACH PICK AND DROP ST MICHAEL, UVONGO, SEA SLOPES, MANABA, TURN LEFT NKONGWENI TURN RIGHT INTO MARGATE POLICE STATION AND TURN LEFT INTOMARGATE TAXI RANK AND RETURN BACK USING THE SAME ROUTES AS DESCRIBED WITH PASSENGERS.

## 12.8 MURCHISON (REHOBOTH) TO PORT SHEPSTONE

FROM MURCHISON TAXI RANK TURN RIGHT INTO MAIN HARDING ROAD AND TURN RIGHT INTO D412 ESPERANZER DRIVE PICK AND DROP TO REHOBOTH AND RETURN BACK INTO MAIN HARDING ROAD PROCEED TO MARBURG AND TURN LEFT INTO NELSON MANDELA DRIVE PICK AND DROP ALONG THE WAY TURN RIGHT INTO RYDER STREET ANOTHER RIGHT INTO DENNIS SHEPSTONE ROAD AND LEFT INTO CORNER STREET PROCEED AND TURN PROCEED TO PASS MARBURG AND TURN LEFT INTO NELSON MANDELA DRIVE PICK AND DROP ALONG THE WAY TURN RIGHT INTO RYDER STREET ANOTHER RIGHT INTO DENNIS SHEPSTONE ROAD AND LEFT INTO CORNER STREET PROCEED AND TURN RIGHT INTO BAZLEY CROSS R102 AND TURN LEFT INTO SINCLAIR ROAD PICK AND DROP INTO ORIBI PLAZA THEN PROCEED INTO AIKEN STREET TURN LEFT ON NELSON MANDELA DRIVE THEN RIGHT INTO RYDER STREET PROCEED INTO PORT SHEPSTONE TAXI RANK AND RETURN BACK USING THE SAME ROUTES AS DESCRIBED.

## 12.9 MURCHISON (ORIBI FLATS) TO PORT SHEPSTONE

FROM MURCHISON TAXI RANK TURN LEFT INTO MAIN HARDING ROAD AND TURN LEFT INTO P262 ORIBI FLATS PICK AND DROP PROCEED TO IDWALA MILLS AND RETURN AND TURN LEFT INTO MAIN HARDING ROAD PROCEED TO MARBURG TURN LEFT TO NELSON MANDELA DRIVE



GAZETTE LGKZNG13-2017-JUL

**REGION: ALL** 

## 12.10 | MURCHISON (MADAKANE) TO PORT SHEPSTONE

FROM MURCHISON TAXI RANK TURN RIGHT INTO MAIN HARDING ROAD THEN LEFT INTO D1098 INTO MADAKANE AREA PICK AND DROP ALONG THE WAY AND RETURN BACK INTO HARDING MAIN ROAD TURN RIGHT PROCEED INTO MARBURG PICK AND DROP. TURN LEFT INTO NELSON MANDELA DRIVE PICK AND DROP ALONG THE WAY TURN RIGHT INTO RYDER STREET ANOTHER RIGHT INTO DENNIS SHEPSTONE ROAD LEFT INTO CORNER STREET PROCEED AND TURN RIGHT INTO BAZLEY CROSS R102 AND TURN LEFT INTO SINCLAIR ROAD PICK AND DROP INTO ORIBI PLAZA THEN PROCEED INTO AIKEN STREET TURN LEFT ON NELSON MANDELA DRIVE THEN RIGHT IN RYDER STREET PROCEED INTO PORT SHEPSTONE TAXI RANK AND RETURN BACK USING THE SAME ROUTES AS DESCRIBED.



LGKZNG13-2017-JUL REGION: ALL

1) Application Number: APP0081612

3) Applicant: HM NDWALANE ID NO. 5602045684089

**Association:** ZAMUKUKHANYA TAXI OWNERS

**ASSOCIATION** 

2) Gazette Number: LGKZNG13-2017-JUL

4) Applicant Address: P.O BOX 74608 PORT SHEPSTONE KWAZULU NATAL

4240

5) Existing Licence Holder: NOT APPLICABLE

**ID NO.** NOT APPLICABLE

6) Existing Licence Holder Address: NOT APPLICABLE

**Operating Licence Number:** 

LGKZN1003000527

8)

7) Type of application: ADD AUTHORISATIONS/ROUTES

**10)** 1 X 12 (SEATED) + 0 (STANDING)

11) Region: UGU-OGWINI

Vehicle Type: MINIBUS

12.1 MURCHISON (JESUS) TO PORT SHEPSTONE

FROM MURCHISON TAXI RANK TURN LEFT INTO MAIN HARDING ROAD AND TURN LEFT INTO KWANGWABE PROCEEDING INTO JESUS LOCATION PICK AND DROP INTO SASTI ROAD AND TURN LEFT INTO DAIRY ROAD CROSS P464 INTO PROTEA ROAD THEN TURN LEFT INTO NELSON MANDELA DRIVE PICK AND DROP ALONG THE WAY TURN RIGHT INTO RYDER STREET ANOTHER RIGHT INTO DENNIS SHEPSTONE ROAD AND LEFT INTO CORNER STREET PROCEED AND TURN RIGHT INTO BAZLEY CROSS R102 AND TURN LEFT INTO SINCLAIR ROAD PICK AND DROP INTO ORIBI PLAZA THEN PROCEED INTO AIKEN STREET TURN LEFT ON NELSON MANDELA DRIVE THEN RIGHT INTO RYDER STREET PROCEED INTO PORT SHEPSTONE TAXI RANK AND RETURN BACK USING THE SAME ROUTES AS DESCRIBED.

**12.2** MURCHISON TO (MBOTSHA) TO PORT SHEPSTONE (ALTERNATIVE)

FROM MURCHISON TAXI RANK TURN LEFT INTO MAIN HARDING ROAD AND TURN RIGHT INTO D1014 PICK AND DROP PROCEED INTO MBOTSHA PASSING MGANKA AND TURN BACK INTO MAIN HARDING ROAD PROCEED INTO MARBURG TURN LEFT INTO NELSON MANDELA DRIVE AND PICK AND DROP ALONG THE WAY TURN RIGHT INTO RYDER STREET ANOTHER RIGHT INTO DENNIS SHEPSTONE ROAD AND LEFT INTO CORNER STREET PROCEED AND TURN RIGHT INTO BAZLEY CROSS R102 AND TURN LEFT INTO SINCLAIR ROAD PICK AND DROP INTO ORIBI PLAZA THEN PROCEED INTO AIKEN STREET TURN LEFT ON NELSON MANDELA DRIVE THEN RIGHT INTO RYDER STREET PROCEED INTO PORT SHEPSTONE TAXI RANK AND RETURN BACK USING THE SAME ROUTES AS DESCRIBED.

12.3 MURCHISON TO IZINGOLWENI.

MURCHISON TAXI RANK TURN RIGHT INTO MAIN HARDING ROAD AND PROCEED ALONG MAIN HARDING ROAD DROP ALONG THE WAY TURN LEFT INTO IZINGOLWENI AND RIGHT P284 IZINGOLWENI TAXI RANK. RETURN BACK WITH NO PASSENGER USING THE SAME ROUTES AS DESCRIBED.

12.4 MURCHISON TO PORT SHEPSTONE

FROM MURCHISON TAXI RANK TURN LEFT INTO MAIN HARDING ROAD PICK AND DROP MAVESHE, CROSS ROADS, NKONKA, KWASTHOLE, KING, MASHEMBENI, GANYAZA, NDUNENI, NOBAMBA, JOJI, ABC, NGWABE, NYENYEZI, MERLEWOOD, MARBURG PROCEED ALONG TURN LEFT INTO NELSON MANDELA DRIVE PICK AND DROP ALONG THE WAY TURN RIGHT INTO RYDER STREET ANOTHER RIGHT INTO DENNIS SHEPSTONE ROAD AND LEFT INTO CORNER STREET PROCEED AND TURN RIGHT INTO BAZLEY CROSS R102 AND TURN LEFT INTO SINCLAIR ROAD PICK AND DROP INTO ORIBI PLAZA THEN PROCEED INTO AIKEN STREET TURN LEFT ON NELSON MANDELA DRIVE THEN RIGHT INTO RYDER STREET PORT SHEPSTONE TAXI RANK AND RETURN BACK USING THE SAME ROUTES AS DESCRIBED

WITH PASSENGERS.



**REGION: ALL** 

### 12.5 MURCHISON (ILLOVO MILLS) TO PORT SHEPSTONE

FROM MURCHISON TAXI RANK LEFT INTO MAIN HARDING ROAD PROCEED INTO MARBURG PICK AND DROP TURN LEFT INTO LEFT INTO P464 PROCEED INTO ILLOVO MILLS AND TURN LEFT INTO PELICAN ROAD AND TURN RIGHT INTO ALBERSVILLE ROAD AND LEFT INTO MEMORIAL ROAD PROCEED INTO REYNOLDS STREET AND TURN RIGHT INTO NELSON MANDELA DRIVE PICK AND DROP ALONG THE WAY TURN RIGHT INTO RYDER STREET ANOTHER RIGHT INTO DENNIS SHEPSTONE ROAD AND LEFT INTO CORNER STREET PROCEED AND TURN RIGHT INTO BAZLEY CROSS R102 AND TURN LEFT INTO SINCLAIR ROAD PICK AND DROP INTO ORIBI PLAZA THEN PROCEED INTO AIKEN STREET TURN LEFT INTO -NELSON MANDELA DRIVE THEN RIGHT INTO RYDER STREET PROCEED INTO PORT SHEPSTONE TAXI RANK AND RETURN BACK USING THE SAME ROUTES AS DESCRIBED.

### 12.6 MURCHISON (MKHOLOMBE) TO PORT SHEPSTONE

FROM MURCHISON TAXI RANK TURN LEFT INTO MAIN HARDING ROAD AND TURN LEFT INTO MKHOLOMBE RETURN BACK INTO CROSS MAIN HARDING ROAD INTO PALM ROAD (MERLEWOOD) AND TURN RIGHT (UNKNOWN ROAD) BACK INTO MAIN HARDING ROAD PROCEED TO PASS MARBURG AND TURN LEFT INTO NELSON MANDELA DRIVE PICK AND DROP ALONG THE WAY TURN RIGHT INTO RYDER STREET ANOTHER RIGHT INTO DENNIS SHEPSTONE ROAD AND LEFT INTO CORNER STREET PROCEED AND TURN RIGHT INTO BAZLEY CROSS R102 AND TURN LEFT INTO SINCLAIR ROAD PICK AND DROP INTO ORIBI PLAZA THEN PROCEED INTO AIKEN STREET TURN LEFT ON NELSON MANDELA DRIVE THEN RIGHT INTO RYDER STREET PROCEED INTO PORT SHEPSTONE TAXI RANK AND RETURN BACK USING THE SAME ROUTES AS DESCRIBED.

### 12.7 MURCHISON TO MARGATE

FROM MURCHISON TAXI RANK TURN LEFT INTO MAIN HARDING ROAD PROCEED AND TURN RIGHT INTO R620 (MARINE DRIVE) PICK AND DROP, UGU MUNICIPALITY, CRESTON COLLEGE, MCDONALD FARM, THE TYDES, TYNERS TURN RIGHT INTO P55 AND PROCEED INTO SOUTH COAST MALL AND TURN BACK INTO P55 TURN RIGHT INTO R102 MARINE DRIVE PROCEED INTO SHELLY BEACH PICK AND DROP ST MICHAEL, UVONGO, SEA SLOPES, MANABA, TURN LEFT NKONGWENI TURN RIGHT INTO MARGATE POLICE STATION AND TURN LEFT INTOMARGATE TAXI RANK AND RETURN BACK USING THE SAME ROUTES AS DESCRIBED WITH PASSENGERS.

# 12.8 MURCHISON (REHOBOTH) TO PORT SHEPSTONE

FROM MURCHISON TAXI RANK TURN RIGHT INTO MAIN HARDING ROAD AND TURN RIGHT INTO D412 ESPERANZER DRIVE PICK AND DROP TO REHOBOTH AND RETURN BACK INTO MAIN HARDING ROAD PROCEED TO MARBURG AND TURN LEFT INTO NELSON MANDELA DRIVE PICK AND DROP ALONG THE WAY TURN RIGHT INTO RYDER STREET ANOTHER RIGHT INTO DENNIS SHEPSTONE ROAD AND LEFT INTO CORNER STREET PROCEED AND TURN PROCEED TO PASS MARBURG AND TURN LEFT INTO NELSON MANDELA DRIVE PICK AND DROP ALONG THE WAY TURN RIGHT INTO RYDER STREET ANOTHER RIGHT INTO DENNIS SHEPSTONE ROAD AND LEFT INTO CORNER STREET PROCEED AND TURN RIGHT INTO BAZLEY CROSS R102 AND TURN LEFT INTO SINCLAIR ROAD PICK AND DROP INTO ORIBI PLAZA THEN PROCEED INTO AIKEN STREET TURN LEFT ON NELSON MANDELA DRIVE THEN RIGHT INTO RYDER STREET PROCEED INTO PORT SHEPSTONE TAXI RANK AND RETURN BACK USING THE SAME ROUTES AS DESCRIBED.

### 12.9 MURCHISON (ORIBI FLATS) TO PORT SHEPSTONE



### 12.10 MURCHISON (MADAKANE) TO PORT SHEPSTONE



LGKZNG13-2017-JUL **REGION: ALL** 

**Application Number: APP0081614** 

3) Applicant: NW CELE ID NO. 6106095466081

Association: ZAMUKUKHANYA TAXI OWNERS

**ASSOCIATION** 

Gazette Number: LGKZNG13-2017-JUL 2)

4) Applicant Address: PO BOX 23054 **PORTSHEPSTONE** KWAZULU-NATAL

Existing Licence Holder: NOT APPLICABLE 5)

**ID NO. NOT APPLICABLE** 

6) **Existing Licence Holder Address:** NOT APPLICABLE

Type of application: ADD AUTHORISATIONS/ROUTES 7)

Vehicle Type: MINIBUS 11) Region: UGU-OGWINI

**Operating Licence Number:** LGKZN1003000184

10) 1 X 15 (SEATED) + 0 (STANDING)

12.1 MURCHISON (JESUS) TO PORT SHEPSTONE

> FROM MURCHISON TAXI RANK TURN LEFT INTO MAIN HARDING ROAD AND TURN LEFT INTO KWANGWABE PROCEEDING INTO JESUS LOCATION PICK AND DROP INTO SASTI ROAD AND TURN LEFT INTO DAIRY ROAD CROSS P464 INTO PROTEA ROAD THEN TURN LEFT INTO NELSON MANDELA DRIVE PICK AND DROP ALONG THE WAY TURN RIGHT INTO RYDER STREET ANOTHER RIGHT INTO DENNIS SHEPSTONE ROAD AND LEFT INTO CORNER STREET PROCEED AND TURN RIGHT INTO BAZLEY CROSS R102 AND TURN LEFT INTO SINCLAIR ROAD PICK AND DROP INTO ORIBI PLAZA THEN PROCEED INTO AIKEN STREET TURN LEFT ON NELSON MANDELA DRIVE THEN RIGHT INTO RYDER STREET PROCEED INTO PORT SHEPSTONE TAXI RANK AND RETURN BACK USING THE SAME ROUTES AS DESCRIBED.

8)

12.2 MURCHISON TO (MBOTSHA) TO PORT SHEPSTONE (ALTERNATIVE)

FROM MURCHISON TAXI RANK TURN LEFT INTO MAIN HARDING ROAD AND TURN RIGHT INTO D1014 PICK AND DROP PROCEED INTO MBOTSHA PASSING MGANKA AND TURN BACK INTO MAIN HARDING ROAD PROCEED INTO MARBURG TURN LEFT INTO NELSON MANDELA DRIVE AND PICK AND DROP ALONG THE WAY TURN RIGHT INTO RYDER STREET ANOTHER RIGHT INTO DENNIS SHEPSTONE ROAD AND LEFT INTO CORNER STREET PROCEED AND TURN RIGHT INTO BAZLEY CROSS R102 AND TURN LEFT INTO SINCLAIR ROAD PICK AND DROP INTO ORIBI PLAZA THEN PROCEED INTO AIKEN STREET TURN LEFT ON NELSON MANDELA DRIVE THEN RIGHT INTO RYDER STREET PROCEED INTO PORT SHEPSTONE TAXI RANK AND RETURN BACK USING THE SAME ROUTES AS DESCRIBED.

12.3 MURCHISON TO IZINGOLWENI.

MURCHISON TAXI RANK TURN RIGHT INTO MAIN HARDING ROAD AND PROCEED ALONG MAIN HARDING ROAD DROP ALONG THE WAY TURN LEFT INTO IZINGOLWENI AND RIGHT P284 IZINGOLWENI TAXI RANK. RETURN BACK WITH NO PASSENGER USING THE SAME ROUTES AS DESCRIBED.

12.4 MURCHISON TO PORT SHEPSTONE

> FROM MURCHISON TAXI RANK TURN LEFT INTO MAIN HARDING ROAD PICK AND DROP MAVESHE, CROSS ROADS, NKONKA, KWASTHOLE, KING, MASHEMBENI, GANYAZA, NDUNENI, NOBAMBA, JOJI, ABC, NGWABE, NYENYEZI, MERLEWOOD, MARBURG PROCEED ALONG TURN LEFT INTO NELSON MANDELA DRIVE PICK AND DROP ALONG THE WAY TURN RIGHT INTO RYDER STREET ANOTHER RIGHT INTO DENNIS SHEPSTONE ROAD AND LEFT INTO CORNER STREET PROCEED AND TURN RIGHT INTO BAZLEY CROSS R102 AND TURN LEFT INTO SINCLAIR ROAD PICK AND DROP INTO ORIBI PLAZA THEN PROCEED INTO AIKEN STREET TURN LEFT ON NELSON MANDELA DRIVE THEN RIGHT INTO RYDER STREET PORT SHEPSTONE TAXI RANK AND RETURN BACK USING THE SAME ROUTES AS **DESCRIBED** WITH PASSENGERS.



### 12.5 MURCHISON (ILLOVO MILLS) TO PORT SHEPSTONE

FROM MURCHISON TAXI RANK LEFT INTO MAIN HARDING ROAD PROCEED INTO MARBURG PICK AND DROP TURN LEFT INTO LEFT INTO P464 PROCEED INTO ILLOVO MILLS AND TURN LEFT INTO PELICAN ROAD AND TURN RIGHT INTO ALBERSVILLE ROAD AND LEFT INTO MEMORIAL ROAD PROCEED INTO REYNOLDS STREET AND TURN RIGHT INTO NELSON MANDELA DRIVE PICK AND DROP ALONG THE WAY TURN RIGHT INTO RYDER STREET ANOTHER RIGHT INTO DENNIS SHEPSTONE ROAD AND LEFT INTO CORNER STREET PROCEED AND TURN RIGHT INTO BAZLEY CROSS R102 AND TURN LEFT INTO SINCLAIR ROAD PICK AND DROP INTO ORIBI PLAZA THEN PROCEED INTO AIKEN STREET TURN LEFT INTO -NELSON MANDELA DRIVE THEN RIGHT INTO RYDER STREET PROCEED INTO PORT SHEPSTONE TAXI RANK AND RETURN BACK USING THE SAME ROUTES AS DESCRIBED.

### **12.6** MURCHISON (MKHOLOMBE) TO PORT SHEPSTONE

FROM MURCHISON TAXI RANK TURN LEFT INTO MAIN HARDING ROAD AND TURN LEFT INTO MKHOLOMBE RETURN BACK INTO CROSS MAIN HARDING ROAD INTO PALM ROAD (MERLEWOOD) AND TURN RIGHT (UNKNOWN ROAD) BACK INTO MAIN HARDING ROAD PROCEED TO PASS MARBURG AND TURN LEFT INTO NELSON MANDELA DRIVE PICK AND DROP ALONG THE WAY TURN RIGHT INTO RYDER STREET ANOTHER RIGHT INTO DENNIS SHEPSTONE ROAD AND LEFT INTO CORNER STREET PROCEED AND TURN RIGHT INTO BAZLEY CROSS R102 AND TURN LEFT INTO SINCLAIR ROAD PICK AND DROP INTO ORIBI PLAZA THEN PROCEED INTO AIKEN STREET TURN LEFT ON NELSON MANDELA DRIVE THEN RIGHT INTO RYDER STREET PROCEED INTO PORT SHEPSTONE TAXI RANK AND RETURN BACK USING THE SAME ROUTES AS DESCRIBED.

#### 12.7 MURCHISON TO MARGATE

FROM MURCHISON TAXI RANK TURN LEFT INTO MAIN HARDING ROAD PROCEED AND TURN RIGHT INTO R620 (MARINE DRIVE) PICK AND DROP, UGU MUNICIPALITY, CRESTON COLLEGE, MCDONALD FARM, THE TYDES, TYNERS TURN RIGHT INTO P55 AND PROCEED INTO SOUTH COAST MALL AND TURN BACK INTO P55 TURN RIGHT INTO R102 MARINE DRIVE PROCEED INTO SHELLY BEACH PICK AND DROP ST MICHAEL, UVONGO, SEA SLOPES, MANABA, TURN LEFT NKONGWENI TURN RIGHT INTO MARGATE POLICE STATION AND TURN LEFT INTOMARGATE TAXI RANK AND RETURN BACK USING THE SAME ROUTES AS DESCRIBED WITH PASSENGERS.

## 12.8 MURCHISON (REHOBOTH) TO PORT SHEPSTONE

FROM MURCHISON TAXI RANK TURN RIGHT INTO MAIN HARDING ROAD AND TURN RIGHT INTO D412 ESPERANZER DRIVE PICK AND DROP TO REHOBOTH AND RETURN BACK INTO MAIN HARDING ROAD PROCEED TO MARBURG AND TURN LEFT INTO NELSON MANDELA DRIVE PICK AND DROP ALONG THE WAY TURN RIGHT INTO RYDER STREET ANOTHER RIGHT INTO DENNIS SHEPSTONE ROAD AND LEFT INTO CORNER STREET PROCEED AND TURN PROCEED TO PASS MARBURG AND TURN LEFT INTO NELSON MANDELA DRIVE PICK AND DROP ALONG THE WAY TURN RIGHT INTO RYDER STREET ANOTHER RIGHT INTO DENNIS SHEPSTONE ROAD AND LEFT INTO CORNER STREET PROCEED AND TURN RIGHT INTO BAZLEY CROSS R102 AND TURN LEFT INTO SINCLAIR ROAD PICK AND DROP INTO ORIBI PLAZA THEN PROCEED INTO AIKEN STREET TURN LEFT ON NELSON MANDELA DRIVE THEN RIGHT INTO RYDER STREET PROCEED INTO PORT SHEPSTONE TAXI RANK AND RETURN BACK USING THE SAME ROUTES AS DESCRIBED.

### 12.9 MURCHISON (ORIBI FLATS) TO PORT SHEPSTONE



REGION: ALL

### 12.10 | MURCHISON (MADAKANE) TO PORT SHEPSTONE

7)



**GAZETTE** 

LGKZNG13-2017-JUL REGION: ALL

1) Application Number: APP0081616

3) Applicant: GT MALISHE ID NO. 5804265782086

Association: ZAMUKUKHANYA TAXI OWNERS

**ASSOCIATION** 

2) Gazette Number: LGKZNG13-2017-JUL

4) Applicant Address: P.O BOX 1664 PORTSHEPSTONE KWAZULU-NATAL

4240

5) Existing Licence Holder: NOT APPLICABLE

**ID NO.** NOT APPLICABLE

6) Existing Licence Holder Address: NOT APPLICABLE

Type of application: ADD AUTHORISATIONS/ROUTES 8) Operating Licence Number:

LGKZN1003000096 **10)** 1 X 15 (SEATED) + 0 (STANDING)

Vehicle Type: MINIBUS

11) Region: UGU-OGWINI

**12.1** MURCHISON (JESUS) TO PORT SHEPSTONE

FROM MURCHISON TAXI RANK TURN LEFT INTO MAIN HARDING ROAD AND TURN LEFT INTO KWANGWABE PROCEEDING INTO JESUS LOCATION PICK AND DROP INTO SASTI ROAD AND TURN LEFT INTO DAIRY ROAD CROSS P464 INTO PROTEA ROAD THEN TURN LEFT INTO NELSON MANDELA DRIVE PICK AND DROP ALONG THE WAY TURN RIGHT INTO RYDER STREET ANOTHER RIGHT INTO DENNIS SHEPSTONE ROAD AND LEFT INTO CORNER STREET PROCEED AND TURN RIGHT INTO BAZLEY CROSS R102 AND TURN LEFT INTO SINCLAIR ROAD PICK AND DROP INTO ORIBI PLAZA THEN PROCEED INTO AIKEN STREET TURN LEFT ON NELSON MANDELA DRIVE THEN RIGHT INTO RYDER STREET PROCEED INTO PORT SHEPSTONE TAXI RANK AND RETURN BACK USING THE SAME ROUTES AS DESCRIBED.

**12.2** MURCHISON TO (MBOTSHA) TO PORT SHEPSTONE (ALTERNATIVE)

FROM MURCHISON TAXI RANK TURN LEFT INTO MAIN HARDING ROAD AND TURN RIGHT INTO D1014 PICK AND DROP PROCEED INTO MBOTSHA PASSING MGANKA AND TURN BACK INTO MAIN HARDING ROAD PROCEED INTO MARBURG TURN LEFT INTO NELSON MANDELA DRIVE AND PICK AND DROP ALONG THE WAY TURN RIGHT INTO RYDER STREET ANOTHER RIGHT INTO DENNIS SHEPSTONE ROAD AND LEFT INTO CORNER STREET PROCEED AND TURN RIGHT INTO BAZLEY CROSS R102 AND TURN LEFT INTO SINCLAIR ROAD PICK AND DROP INTO ORIBI PLAZA THEN PROCEED INTO AIKEN STREET TURN LEFT ON NELSON MANDELA DRIVE THEN RIGHT INTO RYDER STREET PROCEED INTO PORT SHEPSTONE TAXI RANK AND RETURN BACK USING THE SAME ROUTES AS DESCRIBED.

12.3 MURCHISON TO IZINGOLWENI.

MURCHISON TAXI RANK TURN RIGHT INTO MAIN HARDING ROAD AND PROCEED ALONG MAIN HARDING ROAD DROP ALONG THE WAY TURN LEFT INTO IZINGOLWENI AND RIGHT P284 IZINGOLWENI TAXI RANK. RETURN BACK WITH NO PASSENGER USING THE SAME ROUTES AS DESCRIBED.

12.4 MURCHISON TO PORT SHEPSTONE

FROM MURCHISON TAXI RANK TURN LEFT INTO MAIN HARDING ROAD PICK AND DROP MAVESHE, CROSS ROADS, NKONKA, KWASTHOLE, KING, MASHEMBENI, GANYAZA, NDUNENI, NOBAMBA, JOJI, ABC, NGWABE, NYENYEZI, MERLEWOOD, MARBURG PROCEED ALONG TURN LEFT INTO NELSON MANDELA DRIVE PICK AND DROP ALONG THE WAY TURN RIGHT INTO RYDER STREET ANOTHER RIGHT INTO DENNIS SHEPSTONE ROAD AND LEFT INTO CORNER STREET PROCEED AND TURN RIGHT INTO BAZLEY CROSS R102 AND TURN LEFT INTO SINCLAIR ROAD PICK AND DROP INTO ORIBI PLAZA THEN PROCEED INTO AIKEN STREET TURN LEFT ON NELSON MANDELA DRIVE THEN RIGHT INTO RYDER STREET PORT SHEPSTONE TAXI RANK AND RETURN BACK USING THE SAME ROUTES AS DESCRIBED

WITH PASSENGERS.



**REGION: ALL** 

### 12.5 MURCHISON (ILLOVO MILLS) TO PORT SHEPSTONE

FROM MURCHISON TAXI RANK LEFT INTO MAIN HARDING ROAD PROCEED INTO MARBURG PICK AND DROP TURN LEFT INTO LEFT INTO P464 PROCEED INTO ILLOVO MILLS AND TURN LEFT INTO PELICAN ROAD AND TURN RIGHT INTO ALBERSVILLE ROAD AND LEFT INTO MEMORIAL ROAD PROCEED INTO REYNOLDS STREET AND TURN RIGHT INTO NELSON MANDELA DRIVE PICK AND DROP ALONG THE WAY TURN RIGHT INTO RYDER STREET ANOTHER RIGHT INTO DENNIS SHEPSTONE ROAD AND LEFT INTO CORNER STREET PROCEED AND TURN RIGHT INTO BAZLEY CROSS R102 AND TURN LEFT INTO SINCLAIR ROAD PICK AND DROP INTO ORIBI PLAZA THEN PROCEED INTO AIKEN STREET TURN LEFT INTO -NELSON MANDELA DRIVE THEN RIGHT INTO RYDER STREET PROCEED INTO PORT SHEPSTONE TAXI RANK AND RETURN BACK USING THE SAME ROUTES AS DESCRIBED.

### 12.6 MURCHISON (MKHOLOMBE) TO PORT SHEPSTONE

FROM MURCHISON TAXI RANK TURN LEFT INTO MAIN HARDING ROAD AND TURN LEFT INTO MKHOLOMBE RETURN BACK INTO CROSS MAIN HARDING ROAD INTO PALM ROAD (MERLEWOOD) AND TURN RIGHT (UNKNOWN ROAD) BACK INTO MAIN HARDING ROAD PROCEED TO PASS MARBURG AND TURN LEFT INTO NELSON MANDELA DRIVE PICK AND DROP ALONG THE WAY TURN RIGHT INTO RYDER STREET ANOTHER RIGHT INTO DENNIS SHEPSTONE ROAD AND LEFT INTO CORNER STREET PROCEED AND TURN RIGHT INTO BAZLEY CROSS R102 AND TURN LEFT INTO SINCLAIR ROAD PICK AND DROP INTO ORIBI PLAZA THEN PROCEED INTO AIKEN STREET TURN LEFT ON NELSON MANDELA DRIVE THEN RIGHT INTO RYDER STREET PROCEED INTO PORT SHEPSTONE TAXI RANK AND RETURN BACK USING THE SAME ROUTES AS DESCRIBED.

#### 12.7 MURCHISON TO MARGATE

FROM MURCHISON TAXI RANK TURN LEFT INTO MAIN HARDING ROAD PROCEED AND TURN RIGHT INTO R620 (MARINE DRIVE) PICK AND DROP, UGU MUNICIPALITY, CRESTON COLLEGE, MCDONALD FARM, THE TYDES, TYNERS TURN RIGHT INTO P55 AND PROCEED INTO SOUTH COAST MALL AND TURN BACK INTO P55 TURN RIGHT INTO R102 MARINE DRIVE PROCEED INTO SHELLY BEACH PICK AND DROP ST MICHAEL, UVONGO, SEA SLOPES, MANABA, TURN LEFT NKONGWENI TURN RIGHT INTO MARGATE POLICE STATION AND TURN LEFT INTOMARGATE TAXI RANK AND RETURN BACK USING THE SAME ROUTES AS DESCRIBED WITH PASSENGERS.

# 12.8 MURCHISON (REHOBOTH) TO PORT SHEPSTONE

FROM MURCHISON TAXI RANK TURN RIGHT INTO MAIN HARDING ROAD AND TURN RIGHT INTO D412 ESPERANZER DRIVE PICK AND DROP TO REHOBOTH AND RETURN BACK INTO MAIN HARDING ROAD PROCEED TO MARBURG AND TURN LEFT INTO NELSON MANDELA DRIVE PICK AND DROP ALONG THE WAY TURN RIGHT INTO RYDER STREET ANOTHER RIGHT INTO DENNIS SHEPSTONE ROAD AND LEFT INTO CORNER STREET PROCEED AND TURN PROCEED TO PASS MARBURG AND TURN LEFT INTO NELSON MANDELA DRIVE PICK AND DROP ALONG THE WAY TURN RIGHT INTO RYDER STREET ANOTHER RIGHT INTO DENNIS SHEPSTONE ROAD AND LEFT INTO CORNER STREET PROCEED AND TURN RIGHT INTO BAZLEY CROSS R102 AND TURN LEFT INTO SINCLAIR ROAD PICK AND DROP INTO ORIBI PLAZA THEN PROCEED INTO AIKEN STREET TURN LEFT ON NELSON MANDELA DRIVE THEN RIGHT INTO RYDER STREET PROCEED INTO PORT SHEPSTONE TAXI RANK AND RETURN BACK USING THE SAME ROUTES AS DESCRIBED.

### 12.9 MURCHISON (ORIBI FLATS) TO PORT SHEPSTONE



### 12.10 MURCHISON (MADAKANE) TO PORT SHEPSTONE



LGKZNG13-2017-JUL **REGION: ALL** 

**Application Number: APP0081617** 

3) **Applicant: GT MALISHE** ID NO. 5804265782086

Association: ZAMUKUKHANYA TAXI OWNERS

**ASSOCIATION** 

Gazette Number: LGKZNG13-2017-JUL 2)

4) Applicant Address: P.O BOX 1664 **PORTSHEPSTONE** KWAZULU-NATAL

5) **Existing Licence Holder: NOT APPLICABLE** 

**ID NO. NOT APPLICABLE** 

6) **Existing Licence Holder Address:** 

NOT APPLICABLE

Type of application: ADD AUTHORISATIONS/ROUTES 7)

**Operating Licence Number:** 8)

LGKZN1003000190

Vehicle Type: MINIBUS 11) Region: UGU-OGWINI

10) 1 X 15 (SEATED) + 0 (STANDING)

12.1 MURCHISON (JESUS) TO PORT SHEPSTONE

> FROM MURCHISON TAXI RANK TURN LEFT INTO MAIN HARDING ROAD AND TURN LEFT INTO KWANGWABE PROCEEDING INTO JESUS LOCATION PICK AND DROP INTO SASTI ROAD AND TURN LEFT INTO DAIRY ROAD CROSS P464 INTO PROTEA ROAD THEN TURN LEFT INTO NELSON MANDELA DRIVE PICK AND DROP ALONG THE WAY TURN RIGHT INTO RYDER STREET ANOTHER RIGHT INTO DENNIS SHEPSTONE ROAD AND LEFT INTO CORNER STREET PROCEED AND TURN RIGHT INTO BAZLEY CROSS R102 AND TURN LEFT INTO SINCLAIR ROAD PICK AND DROP INTO ORIBI PLAZA THEN PROCEED INTO AIKEN STREET TURN LEFT ON NELSON MANDELA DRIVE THEN RIGHT INTO RYDER STREET PROCEED INTO PORT SHEPSTONE TAXI RANK AND RETURN BACK USING THE SAME ROUTES AS DESCRIBED.

12.2 MURCHISON TO (MBOTSHA) TO PORT SHEPSTONE (ALTERNATIVE)

FROM MURCHISON TAXI RANK TURN LEFT INTO MAIN HARDING ROAD AND TURN RIGHT INTO D1014 PICK AND DROP PROCEED INTO MBOTSHA PASSING MGANKA AND TURN BACK INTO MAIN HARDING ROAD PROCEED INTO MARBURG TURN LEFT INTO NELSON MANDELA DRIVE AND PICK AND DROP ALONG THE WAY TURN RIGHT INTO RYDER STREET ANOTHER RIGHT INTO DENNIS SHEPSTONE ROAD AND LEFT INTO CORNER STREET PROCEED AND TURN RIGHT INTO BAZLEY CROSS R102 AND TURN LEFT INTO SINCLAIR ROAD PICK AND DROP INTO ORIBI PLAZA THEN PROCEED INTO AIKEN STREET TURN LEFT ON NELSON MANDELA DRIVE THEN RIGHT INTO RYDER STREET PROCEED INTO PORT SHEPSTONE TAXI RANK AND RETURN BACK USING THE SAME ROUTES AS DESCRIBED.

12.3 MURCHISON TO IZINGOLWENI.

MURCHISON TAXI RANK TURN RIGHT INTO MAIN HARDING ROAD AND PROCEED ALONG MAIN HARDING ROAD DROP ALONG THE WAY TURN LEFT INTO IZINGOLWENI AND RIGHT P284 IZINGOLWENI TAXI RANK. RETURN BACK WITH NO PASSENGER USING THE SAME ROUTES AS DESCRIBED.

12.4 MURCHISON TO PORT SHEPSTONE

> FROM MURCHISON TAXI RANK TURN LEFT INTO MAIN HARDING ROAD PICK AND DROP MAVESHE, CROSS ROADS, NKONKA, KWASTHOLE, KING, MASHEMBENI, GANYAZA, NDUNENI, NOBAMBA, JOJI, ABC, NGWABE, NYENYEZI, MERLEWOOD, MARBURG PROCEED ALONG TURN LEFT INTO NELSON MANDELA DRIVE PICK AND DROP ALONG THE WAY TURN RIGHT INTO RYDER STREET ANOTHER RIGHT INTO DENNIS SHEPSTONE ROAD AND LEFT INTO CORNER STREET PROCEED AND TURN RIGHT INTO BAZLEY CROSS R102 AND TURN LEFT INTO SINCLAIR ROAD PICK AND DROP INTO ORIBI PLAZA THEN PROCEED INTO AIKEN STREET TURN LEFT ON NELSON MANDELA DRIVE THEN RIGHT INTO RYDER STREET PORT SHEPSTONE TAXI RANK AND RETURN BACK USING THE SAME ROUTES AS DESCRIBED WITH PASSENGERS.



### 12.5 MURCHISON (ILLOVO MILLS) TO PORT SHEPSTONE

FROM MURCHISON TAXI RANK LEFT INTO MAIN HARDING ROAD PROCEED INTO MARBURG PICK AND DROP TURN LEFT INTO LEFT INTO P464 PROCEED INTO ILLOVO MILLS AND TURN LEFT INTO PELICAN ROAD AND TURN RIGHT INTO ALBERSVILLE ROAD AND LEFT INTO MEMORIAL ROAD PROCEED INTO REYNOLDS STREET AND TURN RIGHT INTO NELSON MANDELA DRIVE PICK AND DROP ALONG THE WAY TURN RIGHT INTO RYDER STREET ANOTHER RIGHT INTO DENNIS SHEPSTONE ROAD AND LEFT INTO CORNER STREET PROCEED AND TURN RIGHT INTO BAZLEY CROSS R102 AND TURN LEFT INTO SINCLAIR ROAD PICK AND DROP INTO ORIBI PLAZA THEN PROCEED INTO AIKEN STREET TURN LEFT INTO -NELSON MANDELA DRIVE THEN RIGHT INTO RYDER STREET PROCEED INTO PORT SHEPSTONE TAXI RANK AND RETURN BACK USING THE SAME ROUTES AS DESCRIBED.

### **12.6** MURCHISON (MKHOLOMBE) TO PORT SHEPSTONE

FROM MURCHISON TAXI RANK TURN LEFT INTO MAIN HARDING ROAD AND TURN LEFT INTO MKHOLOMBE RETURN BACK INTO CROSS MAIN HARDING ROAD INTO PALM ROAD (MERLEWOOD) AND TURN RIGHT (UNKNOWN ROAD) BACK INTO MAIN HARDING ROAD PROCEED TO PASS MARBURG AND TURN LEFT INTO NELSON MANDELA DRIVE PICK AND DROP ALONG THE WAY TURN RIGHT INTO RYDER STREET ANOTHER RIGHT INTO DENNIS SHEPSTONE ROAD AND LEFT INTO CORNER STREET PROCEED AND TURN RIGHT INTO BAZLEY CROSS R102 AND TURN LEFT INTO SINCLAIR ROAD PICK AND DROP INTO ORIBI PLAZA THEN PROCEED INTO AIKEN STREET TURN LEFT ON NELSON MANDELA DRIVE THEN RIGHT INTO RYDER STREET PROCEED INTO PORT SHEPSTONE TAXI RANK AND RETURN BACK USING THE SAME ROUTES AS DESCRIBED.

#### 12.7 MURCHISON TO MARGATE

FROM MURCHISON TAXI RANK TURN LEFT INTO MAIN HARDING ROAD PROCEED AND TURN RIGHT INTO R620 (MARINE DRIVE) PICK AND DROP, UGU MUNICIPALITY, CRESTON COLLEGE, MCDONALD FARM, THE TYDES, TYNERS TURN RIGHT INTO P55 AND PROCEED INTO SOUTH COAST MALL AND TURN BACK INTO P55 TURN RIGHT INTO R102 MARINE DRIVE PROCEED INTO SHELLY BEACH PICK AND DROP ST MICHAEL, UVONGO, SEA SLOPES, MANABA, TURN LEFT NKONGWENI TURN RIGHT INTO MARGATE POLICE STATION AND TURN LEFT INTOMARGATE TAXI RANK AND RETURN BACK USING THE SAME ROUTES AS DESCRIBED WITH PASSENGERS.

# 12.8 MURCHISON (REHOBOTH) TO PORT SHEPSTONE

FROM MURCHISON TAXI RANK TURN RIGHT INTO MAIN HARDING ROAD AND TURN RIGHT INTO D412 ESPERANZER DRIVE PICK AND DROP TO REHOBOTH AND RETURN BACK INTO MAIN HARDING ROAD PROCEED TO MARBURG AND TURN LEFT INTO NELSON MANDELA DRIVE PICK AND DROP ALONG THE WAY TURN RIGHT INTO RYDER STREET ANOTHER RIGHT INTO DENNIS SHEPSTONE ROAD AND LEFT INTO CORNER STREET PROCEED AND TURN PROCEED TO PASS MARBURG AND TURN LEFT INTO NELSON MANDELA DRIVE PICK AND DROP ALONG THE WAY TURN RIGHT INTO RYDER STREET ANOTHER RIGHT INTO DENNIS SHEPSTONE ROAD AND LEFT INTO CORNER STREET PROCEED AND TURN RIGHT INTO BAZLEY CROSS R102 AND TURN LEFT INTO SINCLAIR ROAD PICK AND DROP INTO ORIBI PLAZA THEN PROCEED INTO AIKEN STREET TURN LEFT ON NELSON MANDELA DRIVE THEN RIGHT INTO RYDER STREET PROCEED INTO PORT SHEPSTONE TAXI RANK AND RETURN BACK USING THE SAME ROUTES AS DESCRIBED.

### 12.9 MURCHISON (ORIBI FLATS) TO PORT SHEPSTONE



**REGION: ALL** 

12.10 MURCHISON (MADAKANE) TO PORT SHEPSTONE



LGKZNG13-2017-JUL **REGION: ALL** 

1) Application Number: APP0081620

3) Applicant: MA SKHOSANA ID NO. 6711095307084

Association: ZAMUKUKHANYA TAXI OWNERS

**ASSOCIATION** 

2) Gazette Number: LGKZNG13-2017-JUL

4) **Applicant Address:** PO BOX 1407 PORT SHEPSTONE KWAZULU-NATAL

Existing Licence Holder: NOT APPLICABLE 5)

**ID NO. NOT APPLICABLE** 

6) **Existing Licence Holder Address:** NOT APPLICABLE

Type of application: ADD AUTHORISATIONS/ROUTES 7)

Vehicle Type: MINIBUS

LGKZN1003000186

10) 1 X 15 (SEATED) + 0 (STANDING)

**Operating Licence Number:** 

11) Region: UGU-OGWINI

12.1 MURCHISON (JESUS) TO PORT SHEPSTONE

> FROM MURCHISON TAXI RANK TURN LEFT INTO MAIN HARDING ROAD AND TURN LEFT INTO KWANGWABE PROCEEDING INTO JESUS LOCATION PICK AND DROP INTO SASTI ROAD AND TURN LEFT INTO DAIRY ROAD CROSS P464 INTO PROTEA ROAD THEN TURN LEFT INTO NELSON MANDELA DRIVE PICK AND DROP ALONG THE WAY TURN RIGHT INTO RYDER STREET ANOTHER RIGHT INTO DENNIS SHEPSTONE ROAD AND LEFT INTO CORNER STREET PROCEED AND TURN RIGHT INTO BAZLEY CROSS R102 AND TURN LEFT INTO SINCLAIR ROAD PICK AND DROP INTO ORIBI PLAZA THEN PROCEED INTO AIKEN STREET TURN LEFT ON NELSON MANDELA DRIVE THEN RIGHT INTO RYDER STREET PROCEED INTO PORT SHEPSTONE TAXI RANK AND RETURN BACK USING THE SAME ROUTES AS DESCRIBED.

8)

12.2 MURCHISON TO (MBOTSHA) TO PORT SHEPSTONE (ALTERNATIVE)

> FROM MURCHISON TAXI RANK TURN LEFT INTO MAIN HARDING ROAD AND TURN RIGHT INTO D1014 PICK AND DROP PROCEED INTO MBOTSHA PASSING MGANKA AND TURN BACK INTO MAIN HARDING ROAD PROCEED INTO MARBURG TURN LEFT INTO NELSON MANDELA DRIVE AND PICK AND DROP ALONG THE WAY TURN RIGHT INTO RYDER STREET ANOTHER RIGHT INTO DENNIS SHEPSTONE ROAD AND LEFT INTO CORNER STREET PROCEED AND TURN RIGHT INTO BAZLEY CROSS R102 AND TURN LEFT INTO SINCLAIR ROAD PICK AND DROP INTO ORIBI PLAZA THEN PROCEED INTO AIKEN STREET TURN LEFT ON NELSON MANDELA DRIVE THEN RIGHT INTO RYDER STREET PROCEED INTO PORT SHEPSTONE TAXI RANK AND RETURN BACK USING THE SAME ROUTES AS DESCRIBED.

12.3 MURCHISON TO IZINGOLWENI.

MURCHISON TAXI RANK TURN RIGHT INTO MAIN HARDING ROAD AND PROCEED ALONG MAIN HARDING ROAD DROP ALONG THE WAY TURN LEFT INTO IZINGOLWENI AND RIGHT P284 IZINGOLWENI TAXI RANK. RETURN BACK WITH NO PASSENGER USING THE SAME ROUTES AS DESCRIBED.

12.4 MURCHISON TO PORT SHEPSTONE

> FROM MURCHISON TAXI RANK TURN LEFT INTO MAIN HARDING ROAD PICK AND DROP MAVESHE, CROSS ROADS, NKONKA, KWASTHOLE, KING, MASHEMBENI, GANYAZA, NDUNENI, NOBAMBA, JOJI, ABC, NGWABE, NYENYEZI, MERLEWOOD, MARBURG PROCEED ALONG TURN LEFT INTO NELSON MANDELA DRIVE PICK AND DROP ALONG THE WAY TURN RIGHT INTO RYDER STREET ANOTHER RIGHT INTO DENNIS SHEPSTONE ROAD AND LEFT INTO CORNER STREET PROCEED AND TURN RIGHT INTO BAZLEY CROSS R102 AND TURN LEFT INTO SINCLAIR ROAD PICK AND DROP INTO ORIBI PLAZA THEN PROCEED INTO AIKEN STREET TURN LEFT ON NELSON MANDELA DRIVE THEN RIGHT INTO RYDER STREET PORT SHEPSTONE TAXI RANK AND RETURN BACK USING THE SAME ROUTES AS DESCRIBED

WITH PASSENGERS.



**REGION: ALL** 

### 12.5 MURCHISON (ILLOVO MILLS) TO PORT SHEPSTONE

FROM MURCHISON TAXI RANK LEFT INTO MAIN HARDING ROAD PROCEED INTO MARBURG PICK AND DROP TURN LEFT INTO LEFT INTO P464 PROCEED INTO ILLOVO MILLS AND TURN LEFT INTO PELICAN ROAD AND TURN RIGHT INTO ALBERSVILLE ROAD AND LEFT INTO MEMORIAL ROAD PROCEED INTO REYNOLDS STREET AND TURN RIGHT INTO NELSON MANDELA DRIVE PICK AND DROP ALONG THE WAY TURN RIGHT INTO RYDER STREET ANOTHER RIGHT INTO DENNIS SHEPSTONE ROAD AND LEFT INTO CORNER STREET PROCEED AND TURN RIGHT INTO BAZLEY CROSS R102 AND TURN LEFT INTO SINCLAIR ROAD PICK AND DROP INTO ORIBI PLAZA THEN PROCEED INTO AIKEN STREET TURN LEFT INTO -NELSON MANDELA DRIVE THEN RIGHT INTO RYDER STREET PROCEED INTO PORT SHEPSTONE TAXI RANK AND RETURN BACK USING THE SAME ROUTES AS DESCRIBED.

### 12.6 MURCHISON (MKHOLOMBE) TO PORT SHEPSTONE

FROM MURCHISON TAXI RANK TURN LEFT INTO MAIN HARDING ROAD AND TURN LEFT INTO MKHOLOMBE RETURN BACK INTO CROSS MAIN HARDING ROAD INTO PALM ROAD (MERLEWOOD) AND TURN RIGHT (UNKNOWN ROAD) BACK INTO MAIN HARDING ROAD PROCEED TO PASS MARBURG AND TURN LEFT INTO NELSON MANDELA DRIVE PICK AND DROP ALONG THE WAY TURN RIGHT INTO RYDER STREET ANOTHER RIGHT INTO DENNIS SHEPSTONE ROAD AND LEFT INTO CORNER STREET PROCEED AND TURN RIGHT INTO BAZLEY CROSS R102 AND TURN LEFT INTO SINCLAIR ROAD PICK AND DROP INTO ORIBI PLAZA THEN PROCEED INTO AIKEN STREET TURN LEFT ON NELSON MANDELA DRIVE THEN RIGHT INTO RYDER STREET PROCEED INTO PORT SHEPSTONE TAXI RANK AND RETURN BACK USING THE SAME ROUTES AS DESCRIBED.

### 12.7 MURCHISON TO MARGATE

FROM MURCHISON TAXI RANK TURN LEFT INTO MAIN HARDING ROAD PROCEED AND TURN RIGHT INTO R620 (MARINE DRIVE) PICK AND DROP, UGU MUNICIPALITY, CRESTON COLLEGE, MCDONALD FARM, THE TYDES, TYNERS TURN RIGHT INTO P55 AND PROCEED INTO SOUTH COAST MALL AND TURN BACK INTO P55 TURN RIGHT INTO R102 MARINE DRIVE PROCEED INTO SHELLY BEACH PICK AND DROP ST MICHAEL, UVONGO, SEA SLOPES, MANABA, TURN LEFT NKONGWENI TURN RIGHT INTO MARGATE POLICE STATION AND TURN LEFT INTOMARGATE TAXI RANK AND RETURN BACK USING THE SAME ROUTES AS DESCRIBED WITH PASSENGERS.

# 12.8 MURCHISON (REHOBOTH) TO PORT SHEPSTONE

FROM MURCHISON TAXI RANK TURN RIGHT INTO MAIN HARDING ROAD AND TURN RIGHT INTO D412 ESPERANZER DRIVE PICK AND DROP TO REHOBOTH AND RETURN BACK INTO MAIN HARDING ROAD PROCEED TO MARBURG AND TURN LEFT INTO NELSON MANDELA DRIVE PICK AND DROP ALONG THE WAY TURN RIGHT INTO RYDER STREET ANOTHER RIGHT INTO DENNIS SHEPSTONE ROAD AND LEFT INTO CORNER STREET PROCEED AND TURN PROCEED TO PASS MARBURG AND TURN LEFT INTO NELSON MANDELA DRIVE PICK AND DROP ALONG THE WAY TURN RIGHT INTO RYDER STREET ANOTHER RIGHT INTO DENNIS SHEPSTONE ROAD AND LEFT INTO CORNER STREET PROCEED AND TURN RIGHT INTO BAZLEY CROSS R102 AND TURN LEFT INTO SINCLAIR ROAD PICK AND DROP INTO ORIBI PLAZA THEN PROCEED INTO AIKEN STREET TURN LEFT ON NELSON MANDELA DRIVE THEN RIGHT INTO RYDER STREET PROCEED INTO PORT SHEPSTONE TAXI RANK AND RETURN BACK USING THE SAME ROUTES AS DESCRIBED.

### 12.9 MURCHISON (ORIBI FLATS) TO PORT SHEPSTONE



### 12.10 MURCHISON (MADAKANE) TO PORT SHEPSTONE



**REGION: ALL** 

1) Application Number: APP0081621

 Applicant: MA SKHOSANA ID NO. 6711095307084

Association: ZAMUKUKHANYA TAXI OWNERS

**ASSOCIATION** 

2) Gazette Number: LGKZNG13-2017-JUL

4) Applicant Address: PO BOX 1407 PORT SHEPSTONE KWAZULU-NATAL

4240

5) Existing Licence Holder: NOT APPLICABLE

**ID NO.** NOT APPLICABLE

6) Existing Licence Holder Address: NOT APPLICABLE

7) Type of application: ADD AUTHORISATIONS/ROUTES

9) Vehicle Type: MINIBUS

ĹĠKZN1003000185

**10)** 1 X 15 (SEATED) + 0 (STANDING)

**Operating Licence Number:** 

11) Region: UGU-OGWINI

12.1 MURCHISON (JESUS) TO PORT SHEPSTONE

FROM MURCHISON TAXI RANK TURN LEFT INTO MAIN HARDING ROAD AND TURN LEFT INTO KWANGWABE PROCEEDING INTO JESUS LOCATION PICK AND DROP INTO SASTI ROAD AND TURN LEFT INTO DAIRY ROAD CROSS P464 INTO PROTEA ROAD THEN TURN LEFT INTO NELSON MANDELA DRIVE PICK AND DROP ALONG THE WAY TURN RIGHT INTO RYDER STREET ANOTHER RIGHT INTO DENNIS SHEPSTONE ROAD AND LEFT INTO CORNER STREET PROCEED AND TURN RIGHT INTO BAZLEY CROSS R102 AND TURN LEFT INTO SINCLAIR ROAD PICK AND DROP INTO ORIBI PLAZA THEN PROCEED INTO AIKEN STREET TURN LEFT ON NELSON MANDELA DRIVE THEN RIGHT INTO RYDER STREET PROCEED INTO PORT SHEPSTONE TAXI RANK AND RETURN BACK USING THE SAME ROUTES AS DESCRIBED.

8)

**12.2** MURCHISON TO (MBOTSHA) TO PORT SHEPSTONE (ALTERNATIVE)

FROM MURCHISON TAXI RANK TURN LEFT INTO MAIN HARDING ROAD AND TURN RIGHT INTO D1014 PICK AND DROP PROCEED INTO MBOTSHA PASSING MGANKA AND TURN BACK INTO MAIN HARDING ROAD PROCEED INTO MARBURG TURN LEFT INTO NELSON MANDELA DRIVE AND PICK AND DROP ALONG THE WAY TURN RIGHT INTO RYDER STREET ANOTHER RIGHT INTO DENNIS SHEPSTONE ROAD AND LEFT INTO CORNER STREET PROCEED AND TURN RIGHT INTO BAZLEY CROSS R102 AND TURN LEFT INTO SINCLAIR ROAD PICK AND DROP INTO ORIBI PLAZA THEN PROCEED INTO AIKEN STREET TURN LEFT ON NELSON MANDELA DRIVE THEN RIGHT INTO RYDER STREET PROCEED INTO PORT SHEPSTONE TAXI RANK AND RETURN BACK USING THE SAME ROUTES AS DESCRIBED.

12.3 MURCHISON TO IZINGOLWENI.

MURCHISON TAXI RANK TURN RIGHT INTO MAIN HARDING ROAD AND PROCEED ALONG MAIN HARDING ROAD DROP ALONG THE WAY TURN LEFT INTO IZINGOLWENI AND RIGHT P284 IZINGOLWENI TAXI RANK. RETURN BACK WITH NO PASSENGER USING THE SAME ROUTES AS DESCRIBED.

12.4 MURCHISON TO PORT SHEPSTONE

FROM MURCHISON TAXI RANK TURN LEFT INTO MAIN HARDING ROAD PICK AND DROP MAVESHE, CROSS ROADS, NKONKA, KWASTHOLE, KING, MASHEMBENI, GANYAZA, NDUNENI, NOBAMBA, JOJI, ABC, NGWABE, NYENYEZI, MERLEWOOD, MARBURG PROCEED ALONG TURN LEFT INTO NELSON MANDELA DRIVE PICK AND DROP ALONG THE WAY TURN RIGHT INTO RYDER STREET ANOTHER RIGHT INTO DENNIS SHEPSTONE ROAD AND LEFT INTO CORNER STREET PROCEED AND TURN RIGHT INTO BAZLEY CROSS R102 AND TURN LEFT INTO SINCLAIR ROAD PICK AND DROP INTO ORIBI PLAZA THEN PROCEED INTO AIKEN STREET TURN LEFT ON NELSON MANDELA DRIVE THEN RIGHT INTO RYDER STREET PORT SHEPSTONE TAXI RANK AND RETURN BACK USING THE SAME ROUTES AS DESCRIBED

WITH PASSENGERS.



### 12.5 MURCHISON (ILLOVO MILLS) TO PORT SHEPSTONE

FROM MURCHISON TAXI RANK LEFT INTO MAIN HARDING ROAD PROCEED INTO MARBURG PICK AND DROP TURN LEFT INTO LEFT INTO P464 PROCEED INTO ILLOVO MILLS AND TURN LEFT INTO PELICAN ROAD AND TURN RIGHT INTO ALBERSVILLE ROAD AND LEFT INTO MEMORIAL ROAD PROCEED INTO REYNOLDS STREET AND TURN RIGHT INTO NELSON MANDELA DRIVE PICK AND DROP ALONG THE WAY TURN RIGHT INTO RYDER STREET ANOTHER RIGHT INTO DENNIS SHEPSTONE ROAD AND LEFT INTO CORNER STREET PROCEED AND TURN RIGHT INTO BAZLEY CROSS R102 AND TURN LEFT INTO SINCLAIR ROAD PICK AND DROP INTO ORIBI PLAZA THEN PROCEED INTO AIKEN STREET TURN LEFT INTO -NELSON MANDELA DRIVE THEN RIGHT INTO RYDER STREET PROCEED INTO PORT SHEPSTONE TAXI RANK AND RETURN BACK USING THE SAME ROUTES AS DESCRIBED.

### **12.6** MURCHISON (MKHOLOMBE) TO PORT SHEPSTONE

FROM MURCHISON TAXI RANK TURN LEFT INTO MAIN HARDING ROAD AND TURN LEFT INTO MKHOLOMBE RETURN BACK INTO CROSS MAIN HARDING ROAD INTO PALM ROAD (MERLEWOOD) AND TURN RIGHT (UNKNOWN ROAD) BACK INTO MAIN HARDING ROAD PROCEED TO PASS MARBURG AND TURN LEFT INTO NELSON MANDELA DRIVE PICK AND DROP ALONG THE WAY TURN RIGHT INTO RYDER STREET ANOTHER RIGHT INTO DENNIS SHEPSTONE ROAD AND LEFT INTO CORNER STREET PROCEED AND TURN RIGHT INTO BAZLEY CROSS R102 AND TURN LEFT INTO SINCLAIR ROAD PICK AND DROP INTO ORIBI PLAZA THEN PROCEED INTO AIKEN STREET TURN LEFT ON NELSON MANDELA DRIVE THEN RIGHT INTO RYDER STREET PROCEED INTO PORT SHEPSTONE TAXI RANK AND RETURN BACK USING THE SAME ROUTES AS DESCRIBED.

#### 12.7 MURCHISON TO MARGATE

FROM MURCHISON TAXI RANK TURN LEFT INTO MAIN HARDING ROAD PROCEED AND TURN RIGHT INTO R620 (MARINE DRIVE) PICK AND DROP, UGU MUNICIPALITY, CRESTON COLLEGE, MCDONALD FARM, THE TYDES, TYNERS TURN RIGHT INTO P55 AND PROCEED INTO SOUTH COAST MALL AND TURN BACK INTO P55 TURN RIGHT INTO R102 MARINE DRIVE PROCEED INTO SHELLY BEACH PICK AND DROP ST MICHAEL, UVONGO, SEA SLOPES, MANABA, TURN LEFT NKONGWENI TURN RIGHT INTO MARGATE POLICE STATION AND TURN LEFT INTOMARGATE TAXI RANK AND RETURN BACK USING THE SAME ROUTES AS DESCRIBED WITH PASSENGERS.

## 12.8 MURCHISON (REHOBOTH) TO PORT SHEPSTONE

FROM MURCHISON TAXI RANK TURN RIGHT INTO MAIN HARDING ROAD AND TURN RIGHT INTO D412 ESPERANZER DRIVE PICK AND DROP TO REHOBOTH AND RETURN BACK INTO MAIN HARDING ROAD PROCEED TO MARBURG AND TURN LEFT INTO NELSON MANDELA DRIVE PICK AND DROP ALONG THE WAY TURN RIGHT INTO RYDER STREET ANOTHER RIGHT INTO DENNIS SHEPSTONE ROAD AND LEFT INTO CORNER STREET PROCEED AND TURN PROCEED TO PASS MARBURG AND TURN LEFT INTO NELSON MANDELA DRIVE PICK AND DROP ALONG THE WAY TURN RIGHT INTO RYDER STREET ANOTHER RIGHT INTO DENNIS SHEPSTONE ROAD AND LEFT INTO CORNER STREET PROCEED AND TURN RIGHT INTO BAZLEY CROSS R102 AND TURN LEFT INTO SINCLAIR ROAD PICK AND DROP INTO ORIBI PLAZA THEN PROCEED INTO AIKEN STREET TURN LEFT ON NELSON MANDELA DRIVE THEN RIGHT INTO RYDER STREET PROCEED INTO PORT SHEPSTONE TAXI RANK AND RETURN BACK USING THE SAME ROUTES AS DESCRIBED.

### 12.9 MURCHISON (ORIBI FLATS) TO PORT SHEPSTONE



REGION: ALL

## 12.10 MURCHISON (MADAKANE) TO PORT SHEPSTONE



LGKZNG13-2017-JUL **REGION: ALL** 

**Application Number: APP0081669** 

3) Applicant: SB MOYO ID NO. 7411095447084

Association: ZAMUKUKHANYA TAXI OWNERS

**ASSOCIATION** 

Existing Licence Holder: NOT APPLICABLE

**ID NO. NOT APPLICABLE** 

Gazette Number: LGKZNG13-2017-JUL 2)

4) **Applicant Address:** PO BOX54271 **MARBURG** KW ZULU NATAL 4252

**Existing Licence Holder Address:** 

NOT APPLICABLE

7) Type of application: ADD AUTHORISATIONS/ROUTES

Vehicle Type: MINIBUS 11) Region: UGU-OGWINI

8) **Operating Licence Number:** 

LGKZN1003000203

1 X 15 (SEATED) + 0 (STANDING) 10)

12.1 MURCHISON (JESUS) TO PORT SHEPSTONE

> FROM MURCHISON TAXI RANK TURN LEFT INTO MAIN HARDING ROAD AND TURN LEFT INTO KWANGWABE PROCEEDING INTO JESUS LOCATION PICK AND DROP INTO SASTI ROAD AND TURN LEFT INTO DAIRY ROAD CROSS P464 INTO PROTEA ROAD THEN TURN LEFT INTO NELSON MANDELA DRIVE PICK AND DROP ALONG THE WAY TURN RIGHT INTO RYDER STREET ANOTHER RIGHT INTO DENNIS SHEPSTONE ROAD AND LEFT INTO CORNER STREET PROCEED AND TURN RIGHT INTO BAZLEY CROSS R102 AND TURN LEFT INTO SINCLAIR ROAD PICK AND DROP INTO ORIBI PLAZA THEN PROCEED INTO AIKEN STREET TURN LEFT ON NELSON MANDELA DRIVE THEN RIGHT INTO RYDER STREET PROCEED INTO PORT SHEPSTONE TAXI RANK AND RETURN BACK USING THE SAME ROUTES AS DESCRIBED.

12.2 MURCHISON TO (MBOTSHA) TO PORT SHEPSTONE (ALTERNATIVE)

> FROM MURCHISON TAXI RANK TURN LEFT INTO MAIN HARDING ROAD AND TURN RIGHT INTO D1014 PICK AND DROP PROCEED INTO MBOTSHA PASSING MGANKA AND TURN BACK INTO MAIN HARDING ROAD PROCEED INTO MARBURG TURN LEFT INTO NELSON MANDELA DRIVE AND PICK AND DROP ALONG THE WAY TURN RIGHT INTO RYDER STREET ANOTHER RIGHT INTO DENNIS SHEPSTONE ROAD AND LEFT INTO CORNER STREET PROCEED AND TURN RIGHT INTO BAZLEY CROSS R102 AND TURN LEFT INTO SINCLAIR ROAD PICK AND DROP INTO ORIBI PLAZA THEN PROCEED INTO AIKEN STREET TURN LEFT ON NELSON MANDELA DRIVE THEN RIGHT INTO RYDER STREET PROCEED INTO PORT SHEPSTONE TAXI RANK AND RETURN BACK USING THE SAME ROUTES AS DESCRIBED.

12.3 MURCHISON TO IZINGOLWENI

MURCHISON TAXI RANK TURN RIGHT INTO MAIN HARDING ROAD AND PROCEED ALONG MAIN HARDING ROAD DROP ALONG THE WAY TURN LEFT INTO IZINGOLWENI AND RIGHT P284 IZINGOLWENI TAXI RANK. RETURN BACK WITH NO PASSENGER USING THE SAME ROUTES AS DESCRIBED.

12.4 MURCHISON TO PORT SHEPSTONE

> FROM MURCHISON TAXI RANK TURN LEFT INTO MAIN HARDING ROAD PICK AND DROP MAVESHE, CROSS ROADS, NKONKA, KWASTHOLE, KING, MASHEMBENI, GANYAZA, NDUNENI, NOBAMBA, JOJI, ABC, NGWABE, NYENYEZI, MERLEWOOD, MARBURG PROCEED ALONG TURN LEFT INTO NELSON MANDELA DRIVE PICK AND DROP ALONG THE WAY TURN RIGHT INTO RYDER STREET ANOTHER RIGHT INTO DENNIS SHEPSTONE ROAD AND LEFT INTO CORNER STREET PROCEED AND TURN RIGHT INTO BAZLEY CROSS R102 AND TURN LEFT INTO SINCLAIR ROAD PICK AND DROP INTO ORIBI PLAZA THEN PROCEED INTO AIKEN STREET TURN LEFT ON NELSON MANDELA DRIVE THEN RIGHT INTO RYDER STREET PORT SHEPSTONE TAXI RANK AND RETURN BACK USING THE SAME ROUTES AS **DESCRIBED** WITH PASSENGERS.



**REGION: ALL** 

### 12.5 MURCHISON (ILLOVO MILLS) TO PORT SHEPSTONE

FROM MURCHISON TAXI RANK LEFT INTO MAIN HARDING ROAD PROCEED INTO MARBURG PICK AND DROP TURN LEFT INTO LEFT INTO P464 PROCEED INTO ILLOVO MILLS AND TURN LEFT INTO PELICAN ROAD AND TURN RIGHT INTO ALBERSVILLE ROAD AND LEFT INTO MEMORIAL ROAD PROCEED INTO REYNOLDS STREET AND TURN RIGHT INTO NELSON MANDELA DRIVE PICK AND DROP ALONG THE WAY TURN RIGHT INTO RYDER STREET ANOTHER RIGHT INTO DENNIS SHEPSTONE ROAD AND LEFT INTO CORNER STREET PROCEED AND TURN RIGHT INTO BAZLEY CROSS R102 AND TURN LEFT INTO SINCLAIR ROAD PICK AND DROP INTO ORIBI PLAZA THEN PROCEED INTO AIKEN STREET TURN LEFT INTO -NELSON MANDELA DRIVE THEN RIGHT INTO RYDER STREET PROCEED INTO PORT SHEPSTONE TAXI RANK AND RETURN BACK USING THE SAME ROUTES AS DESCRIBED.

### 12.6 MURCHISON (MKHOLOMBE) TO PORT SHEPSTONE

FROM MURCHISON TAXI RANK TURN LEFT INTO MAIN HARDING ROAD AND TURN LEFT INTO MKHOLOMBE RETURN BACK INTO CROSS MAIN HARDING ROAD INTO PALM ROAD (MERLEWOOD) AND TURN RIGHT (UNKNOWN ROAD) BACK INTO MAIN HARDING ROAD PROCEED TO PASS MARBURG AND TURN LEFT INTO NELSON MANDELA DRIVE PICK AND DROP ALONG THE WAY TURN RIGHT INTO RYDER STREET ANOTHER RIGHT INTO DENNIS SHEPSTONE ROAD AND LEFT INTO CORNER STREET PROCEED AND TURN RIGHT INTO BAZLEY CROSS R102 AND TURN LEFT INTO SINCLAIR ROAD PICK AND DROP INTO ORIBI PLAZA THEN PROCEED INTO AIKEN STREET TURN LEFT ON NELSON MANDELA DRIVE THEN RIGHT INTO RYDER STREET PROCEED INTO PORT SHEPSTONE TAXI RANK AND RETURN BACK USING THE SAME ROUTES AS DESCRIBED.

### 12.7 MURCHISON TO MARGATE

FROM MURCHISON TAXI RANK TURN LEFT INTO MAIN HARDING ROAD PROCEED AND TURN RIGHT INTO R620 (MARINE DRIVE) PICK AND DROP, UGU MUNICIPALITY, CRESTON COLLEGE, MCDONALD FARM, THE TYDES, TYNERS TURN RIGHT INTO P55 AND PROCEED INTO SOUTH COAST MALL AND TURN BACK INTO P55 TURN RIGHT INTO R102 MARINE DRIVE PROCEED INTO SHELLY BEACH PICK AND DROP ST MICHAEL, UVONGO, SEA SLOPES, MANABA, TURN LEFT NKONGWENI TURN RIGHT INTO MARGATE POLICE STATION AND TURN LEFT INTOMARGATE TAXI RANK AND RETURN BACK USING THE SAME ROUTES AS DESCRIBED WITH PASSENGERS.

# 12.8 MURCHISON (REHOBOTH) TO PORT SHEPSTONE

FROM MURCHISON TAXI RANK TURN RIGHT INTO MAIN HARDING ROAD AND TURN RIGHT INTO D412 ESPERANZER DRIVE PICK AND DROP TO REHOBOTH AND RETURN BACK INTO MAIN HARDING ROAD PROCEED TO MARBURG AND TURN LEFT INTO NELSON MANDELA DRIVE PICK AND DROP ALONG THE WAY TURN RIGHT INTO RYDER STREET ANOTHER RIGHT INTO DENNIS SHEPSTONE ROAD AND LEFT INTO CORNER STREET PROCEED AND TURN PROCEED TO PASS MARBURG AND TURN LEFT INTO NELSON MANDELA DRIVE PICK AND DROP ALONG THE WAY TURN RIGHT INTO RYDER STREET ANOTHER RIGHT INTO DENNIS SHEPSTONE ROAD AND LEFT INTO CORNER STREET PROCEED AND TURN RIGHT INTO BAZLEY CROSS R102 AND TURN LEFT INTO SINCLAIR ROAD PICK AND DROP INTO ORIBI PLAZA THEN PROCEED INTO AIKEN STREET TURN LEFT ON NELSON MANDELA DRIVE THEN RIGHT INTO RYDER STREET PROCEED INTO PORT SHEPSTONE TAXI RANK AND RETURN BACK USING THE SAME ROUTES AS DESCRIBED.

### 12.9 MURCHISON (ORIBI FLATS) TO PORT SHEPSTONE



### **12.10** MURCHISON (MADAKANE) TO PORT SHEPSTONE



LGKZNG13-2017-JUL REGION: ALL

1) Application Number: APP0081671

 Applicant: KC ZITHUMANE ID NO. 6512135366084

**Association:** ZAMUKUKHANYA TAXI OWNERS

**ASSOCIATION** 

5) Existing Licence Holder: NOT APPLICABLE

**ID NO. NOT APPLICABLE** 

2) Gazette Number: LGKZNG13-2017-JUL

4) Applicant Address:
PO BOX 12855
MURCHISON, PORT SHEPSTONE
KWA ZULU NATAL
4240

Existing Licence Holder Address:

NOT APPLICABLE

7) Type of application: ADD AUTHORISATIONS/ROUTES

9) Vehicle Type: MINIBUS

8) Operating Licence Number: LGKZN1003000335

**10)** 1 X 15 (SEATED) + 0 (STANDING)

11) Region: UGU-OGWINI

12.1 MURCHISON (JESUS) TO PORT SHEPSTONE

FROM MURCHISON TAXI RANK TURN LEFT INTO MAIN HARDING ROAD AND TURN LEFT INTO KWANGWABE PROCEEDING INTO JESUS LOCATION PICK AND DROP INTO SASTI ROAD AND TURN LEFT INTO DAIRY ROAD CROSS P464 INTO PROTEA ROAD THEN TURN LEFT INTO NELSON MANDELA DRIVE PICK AND DROP ALONG THE WAY TURN RIGHT INTO RYDER STREET ANOTHER RIGHT INTO DENNIS SHEPSTONE ROAD AND LEFT INTO CORNER STREET PROCEED AND TURN RIGHT INTO BAZLEY CROSS R102 AND TURN LEFT INTO SINCLAIR ROAD PICK AND DROP INTO ORIBI PLAZA THEN PROCEED INTO AIKEN STREET TURN LEFT ON NELSON MANDELA DRIVE THEN RIGHT INTO RYDER STREET PROCEED INTO PORT SHEPSTONE TAXI RANK AND RETURN BACK USING THE SAME ROUTES AS DESCRIBED.

12.2 MURCHISON TO (MBOTSHA) TO PORT SHEPSTONE (ALTERNATIVE)

FROM MURCHISON TAXI RANK TURN LEFT INTO MAIN HARDING ROAD AND TURN RIGHT INTO D1014 PICK AND DROP PROCEED INTO MBOTSHA PASSING MGANKA AND TURN BACK INTO MAIN HARDING ROAD PROCEED INTO MARBURG TURN LEFT INTO NELSON MANDELA DRIVE AND PICK AND DROP ALONG THE WAY TURN RIGHT INTO RYDER STREET ANOTHER RIGHT INTO DENNIS SHEPSTONE ROAD AND LEFT INTO CORNER STREET PROCEED AND TURN RIGHT INTO BAZLEY CROSS R102 AND TURN LEFT INTO SINCLAIR ROAD PICK AND DROP INTO ORIBI PLAZA THEN PROCEED INTO AIKEN STREET TURN LEFT ON NELSON MANDELA DRIVE THEN RIGHT INTO RYDER STREET PROCEED INTO PORT SHEPSTONE TAXI RANK AND RETURN BACK USING THE SAME ROUTES AS DESCRIBED.

12.3 MURCHISON TO IZINGOLWENI.

MURCHISON TAXI RANK TURN RIGHT INTO MAIN HARDING ROAD AND PROCEED ALONG MAIN HARDING ROAD DROP ALONG THE WAY TURN LEFT INTO IZINGOLWENI AND RIGHT P284 IZINGOLWENI TAXI RANK. RETURN BACK WITH NO PASSENGER USING THE SAME ROUTES AS DESCRIBED.

12.4 MURCHISON TO PORT SHEPSTONE

FROM MURCHISON TAXI RANK TURN LEFT INTO MAIN HARDING ROAD PICK AND DROP MAVESHE, CROSS ROADS, NKONKA, KWASTHOLE, KING, MASHEMBENI, GANYAZA, NDUNENI, NOBAMBA, JOJI, ABC, NGWABE, NYENYEZI, MERLEWOOD, MARBURG PROCEED ALONG TURN LEFT INTO NELSON MANDELA DRIVE PICK AND DROP ALONG THE WAY TURN RIGHT INTO RYDER STREET ANOTHER RIGHT INTO DENNIS SHEPSTONE ROAD AND LEFT INTO CORNER STREET PROCEED AND TURN RIGHT INTO BAZLEY CROSS R102 AND TURN LEFT INTO SINCLAIR ROAD PICK AND DROP INTO ORIBI PLAZA THEN PROCEED INTO AIKEN STREET TURN LEFT ON NELSON MANDELA DRIVE THEN RIGHT INTO RYDER STREET PORT SHEPSTONE TAXI RANK AND RETURN BACK USING THE SAME ROUTES AS DESCRIBED WITH PASSENGERS.

This gazette is also available free online at www.gpwonline.co.za



### 12.5 MURCHISON (ILLOVO MILLS) TO PORT SHEPSTONE

FROM MURCHISON TAXI RANK LEFT INTO MAIN HARDING ROAD PROCEED INTO MARBURG PICK AND DROP TURN LEFT INTO LEFT INTO P464 PROCEED INTO ILLOVO MILLS AND TURN LEFT INTO PELICAN ROAD AND TURN RIGHT INTO ALBERSVILLE ROAD AND LEFT INTO MEMORIAL ROAD PROCEED INTO REYNOLDS STREET AND TURN RIGHT INTO NELSON MANDELA DRIVE PICK AND DROP ALONG THE WAY TURN RIGHT INTO RYDER STREET ANOTHER RIGHT INTO DENNIS SHEPSTONE ROAD AND LEFT INTO CORNER STREET PROCEED AND TURN RIGHT INTO BAZLEY CROSS R102 AND TURN LEFT INTO SINCLAIR ROAD PICK AND DROP INTO ORIBI PLAZA THEN PROCEED INTO AIKEN STREET TURN LEFT INTO -NELSON MANDELA DRIVE THEN RIGHT INTO RYDER STREET PROCEED INTO PORT SHEPSTONE TAXI RANK AND RETURN BACK USING THE SAME ROUTES AS DESCRIBED.

### **12.6** MURCHISON (MKHOLOMBE) TO PORT SHEPSTONE

FROM MURCHISON TAXI RANK TURN LEFT INTO MAIN HARDING ROAD AND TURN LEFT INTO MKHOLOMBE RETURN BACK INTO CROSS MAIN HARDING ROAD INTO PALM ROAD (MERLEWOOD) AND TURN RIGHT (UNKNOWN ROAD) BACK INTO MAIN HARDING ROAD PROCEED TO PASS MARBURG AND TURN LEFT INTO NELSON MANDELA DRIVE PICK AND DROP ALONG THE WAY TURN RIGHT INTO RYDER STREET ANOTHER RIGHT INTO DENNIS SHEPSTONE ROAD AND LEFT INTO CORNER STREET PROCEED AND TURN RIGHT INTO BAZLEY CROSS R102 AND TURN LEFT INTO SINCLAIR ROAD PICK AND DROP INTO ORIBI PLAZA THEN PROCEED INTO AIKEN STREET TURN LEFT ON NELSON MANDELA DRIVE THEN RIGHT INTO RYDER STREET PROCEED INTO PORT SHEPSTONE TAXI RANK AND RETURN BACK USING THE SAME ROUTES AS DESCRIBED.

#### 12.7 MURCHISON TO MARGATE

FROM MURCHISON TAXI RANK TURN LEFT INTO MAIN HARDING ROAD PROCEED AND TURN RIGHT INTO R620 (MARINE DRIVE) PICK AND DROP, UGU MUNICIPALITY, CRESTON COLLEGE, MCDONALD FARM, THE TYDES, TYNERS TURN RIGHT INTO P55 AND PROCEED INTO SOUTH COAST MALL AND TURN BACK INTO P55 TURN RIGHT INTO R102 MARINE DRIVE PROCEED INTO SHELLY BEACH PICK AND DROP ST MICHAEL, UVONGO, SEA SLOPES, MANABA, TURN LEFT NKONGWENI TURN RIGHT INTO MARGATE POLICE STATION AND TURN LEFT INTOMARGATE TAXI RANK AND RETURN BACK USING THE SAME ROUTES AS DESCRIBED WITH PASSENGERS.

## 12.8 MURCHISON (REHOBOTH) TO PORT SHEPSTONE

FROM MURCHISON TAXI RANK TURN RIGHT INTO MAIN HARDING ROAD AND TURN RIGHT INTO D412 ESPERANZER DRIVE PICK AND DROP TO REHOBOTH AND RETURN BACK INTO MAIN HARDING ROAD PROCEED TO MARBURG AND TURN LEFT INTO NELSON MANDELA DRIVE PICK AND DROP ALONG THE WAY TURN RIGHT INTO RYDER STREET ANOTHER RIGHT INTO DENNIS SHEPSTONE ROAD AND LEFT INTO CORNER STREET PROCEED AND TURN PROCEED TO PASS MARBURG AND TURN LEFT INTO NELSON MANDELA DRIVE PICK AND DROP ALONG THE WAY TURN RIGHT INTO RYDER STREET ANOTHER RIGHT INTO DENNIS SHEPSTONE ROAD AND LEFT INTO CORNER STREET PROCEED AND TURN RIGHT INTO BAZLEY CROSS R102 AND TURN LEFT INTO SINCLAIR ROAD PICK AND DROP INTO ORIBI PLAZA THEN PROCEED INTO AIKEN STREET TURN LEFT ON NELSON MANDELA DRIVE THEN RIGHT INTO RYDER STREET PROCEED INTO PORT SHEPSTONE TAXI RANK AND RETURN BACK USING THE SAME ROUTES AS DESCRIBED.

### 12.9 MURCHISON (ORIBI FLATS) TO PORT SHEPSTONE



**REGION: ALL** 

### 12.10 MURCHISON (MADAKANE) TO PORT SHEPSTONE



LGKZNG13-2017-JUL REGION: ALL

1) Application Number: APP0081673

 Applicant: GT MALISHE ID NO. 5804265782086

Association: ZAMUKUKHANYA TAXI OWNERS

**ASSOCIATION** 

2) Gazette Number: LGKZNG13-2017-JUL

4) Applicant Address: P.O BOX 1664 PORTSHEPSTONE KWAZULU-NATAL

4240

5) Existing Licence Holder: NOT APPLICABLE

**ID NO.** NOT APPLICABLE

6) Existing Licence Holder Address:

NOT APPLICABLE

7) Type of application: ADD AUTHORISATIONS/ROUTES

9) Vehicle Type: MINIBUS

8) Operating Licence Number: LGKZN1003000246

**10)** 1 X 15 (SEATED) + 0 (STANDING)

11) Region: UGU-OGWINI

12.1 MURCHISON (JESUS) TO PORT SHEPSTONE

FROM MURCHISON TAXI RANK TURN LEFT INTO MAIN HARDING ROAD AND TURN LEFT INTO KWANGWABE PROCEEDING INTO JESUS LOCATION PICK AND DROP INTO SASTI ROAD AND TURN LEFT INTO DAIRY ROAD CROSS P464 INTO PROTEA ROAD THEN TURN LEFT INTO NELSON MANDELA DRIVE PICK AND DROP ALONG THE WAY TURN RIGHT INTO RYDER STREET ANOTHER RIGHT INTO DENNIS SHEPSTONE ROAD AND LEFT INTO CORNER STREET PROCEED AND TURN RIGHT INTO BAZLEY CROSS R102 AND TURN LEFT INTO SINCLAIR ROAD PICK AND DROP INTO ORIBI PLAZA THEN PROCEED INTO AIKEN STREET TURN LEFT ON NELSON MANDELA DRIVE THEN RIGHT INTO RYDER STREET PROCEED INTO PORT SHEPSTONE TAXI RANK AND RETURN BACK USING THE SAME ROUTES AS DESCRIBED.

**12.2** MURCHISON TO (MBOTSHA) TO PORT SHEPSTONE (ALTERNATIVE)

FROM MURCHISON TAXI RANK TURN LEFT INTO MAIN HARDING ROAD AND TURN RIGHT INTO D1014 PICK AND DROP PROCEED INTO MBOTSHA PASSING MGANKA AND TURN BACK INTO MAIN HARDING ROAD PROCEED INTO MARBURG TURN LEFT INTO NELSON MANDELA DRIVE AND PICK AND DROP ALONG THE WAY TURN RIGHT INTO RYDER STREET ANOTHER RIGHT INTO DENNIS SHEPSTONE ROAD AND LEFT INTO CORNER STREET PROCEED AND TURN RIGHT INTO BAZLEY CROSS R102 AND TURN LEFT INTO SINCLAIR ROAD PICK AND DROP INTO ORIBI PLAZA THEN PROCEED INTO AIKEN STREET TURN LEFT ON NELSON MANDELA DRIVE THEN RIGHT INTO RYDER STREET PROCEED INTO PORT SHEPSTONE TAXI RANK AND RETURN BACK USING THE SAME ROUTES AS DESCRIBED.

12.3 MURCHISON TO IZINGOLWENI.

MURCHISON TAXI RANK TURN RIGHT INTO MAIN HARDING ROAD AND PROCEED ALONG MAIN HARDING ROAD DROP ALONG THE WAY TURN LEFT INTO IZINGOLWENI AND RIGHT P284 IZINGOLWENI TAXI RANK. RETURN BACK WITH NO PASSENGER USING THE SAME ROUTES AS DESCRIBED.

12.4 MURCHISON TO PORT SHEPSTONE

FROM MURCHISON TAXI RANK TURN LEFT INTO MAIN HARDING ROAD PICK AND DROP MAVESHE, CROSS ROADS, NKONKA, KWASTHOLE, KING, MASHEMBENI, GANYAZA, NDUNENI, NOBAMBA, JOJI, ABC, NGWABE, NYENYEZI, MERLEWOOD, MARBURG PROCEED ALONG TURN LEFT INTO NELSON MANDELA DRIVE PICK AND DROP ALONG THE WAY TURN RIGHT INTO RYDER STREET ANOTHER RIGHT INTO DENNIS SHEPSTONE ROAD AND LEFT INTO CORNER STREET PROCEED AND TURN RIGHT INTO BAZLEY CROSS R102 AND TURN LEFT INTO SINCLAIR ROAD PICK AND DROP INTO ORIBI PLAZA THEN PROCEED INTO AIKEN STREET TURN LEFT ON NELSON MANDELA DRIVE THEN RIGHT INTO RYDER STREET PORT SHEPSTONE TAXI RANK AND RETURN BACK USING THE SAME ROUTES AS DESCRIBED

WITH PASSENGERS.



REGION: ALL

### 12.5 MURCHISON (ILLOVO MILLS) TO PORT SHEPSTONE

FROM MURCHISON TAXI RANK LEFT INTO MAIN HARDING ROAD PROCEED INTO MARBURG PICK AND DROP TURN LEFT INTO LEFT INTO P464 PROCEED INTO ILLOVO MILLS AND TURN LEFT INTO PELICAN ROAD AND TURN RIGHT INTO ALBERSVILLE ROAD AND LEFT INTO MEMORIAL ROAD PROCEED INTO REYNOLDS STREET AND TURN RIGHT INTO NELSON MANDELA DRIVE PICK AND DROP ALONG THE WAY TURN RIGHT INTO RYDER STREET ANOTHER RIGHT INTO DENNIS SHEPSTONE ROAD AND LEFT INTO CORNER STREET PROCEED AND TURN RIGHT INTO BAZLEY CROSS R102 AND TURN LEFT INTO SINCLAIR ROAD PICK AND DROP INTO ORIBI PLAZA THEN PROCEED INTO AIKEN STREET TURN LEFT INTO -NELSON MANDELA DRIVE THEN RIGHT INTO RYDER STREET PROCEED INTO PORT SHEPSTONE TAXI RANK AND RETURN BACK USING THE SAME ROUTES AS DESCRIBED.

### 12.6 MURCHISON (MKHOLOMBE) TO PORT SHEPSTONE

FROM MURCHISON TAXI RANK TURN LEFT INTO MAIN HARDING ROAD AND TURN LEFT INTO MKHOLOMBE RETURN BACK INTO CROSS MAIN HARDING ROAD INTO PALM ROAD (MERLEWOOD) AND TURN RIGHT (UNKNOWN ROAD) BACK INTO MAIN HARDING ROAD PROCEED TO PASS MARBURG AND TURN LEFT INTO NELSON MANDELA DRIVE PICK AND DROP ALONG THE WAY TURN RIGHT INTO RYDER STREET ANOTHER RIGHT INTO DENNIS SHEPSTONE ROAD AND LEFT INTO CORNER STREET PROCEED AND TURN RIGHT INTO BAZLEY CROSS R102 AND TURN LEFT INTO SINCLAIR ROAD PICK AND DROP INTO ORIBI PLAZA THEN PROCEED INTO AIKEN STREET TURN LEFT ON NELSON MANDELA DRIVE THEN RIGHT INTO RYDER STREET PROCEED INTO PORT SHEPSTONE TAXI RANK AND RETURN BACK USING THE SAME ROUTES AS DESCRIBED.

### 12.7 MURCHISON TO MARGATE

FROM MURCHISON TAXI RANK TURN LEFT INTO MAIN HARDING ROAD PROCEED AND TURN RIGHT INTO R620 (MARINE DRIVE) PICK AND DROP, UGU MUNICIPALITY, CRESTON COLLEGE, MCDONALD FARM, THE TYDES, TYNERS TURN RIGHT INTO P55 AND PROCEED INTO SOUTH COAST MALL AND TURN BACK INTO P55 TURN RIGHT INTO R102 MARINE DRIVE PROCEED INTO SHELLY BEACH PICK AND DROP ST MICHAEL, UVONGO, SEA SLOPES, MANABA, TURN LEFT NKONGWENI TURN RIGHT INTO MARGATE POLICE STATION AND TURN LEFT INTOMARGATE TAXI RANK AND RETURN BACK USING THE SAME ROUTES AS DESCRIBED WITH PASSENGERS.

# 12.8 MURCHISON (REHOBOTH) TO PORT SHEPSTONE

FROM MURCHISON TAXI RANK TURN RIGHT INTO MAIN HARDING ROAD AND TURN RIGHT INTO D412 ESPERANZER DRIVE PICK AND DROP TO REHOBOTH AND RETURN BACK INTO MAIN HARDING ROAD PROCEED TO MARBURG AND TURN LEFT INTO NELSON MANDELA DRIVE PICK AND DROP ALONG THE WAY TURN RIGHT INTO RYDER STREET ANOTHER RIGHT INTO DENNIS SHEPSTONE ROAD AND LEFT INTO CORNER STREET PROCEED AND TURN PROCEED TO PASS MARBURG AND TURN LEFT INTO NELSON MANDELA DRIVE PICK AND DROP ALONG THE WAY TURN RIGHT INTO RYDER STREET ANOTHER RIGHT INTO DENNIS SHEPSTONE ROAD AND LEFT INTO CORNER STREET PROCEED AND TURN RIGHT INTO BAZLEY CROSS R102 AND TURN LEFT INTO SINCLAIR ROAD PICK AND DROP INTO ORIBI PLAZA THEN PROCEED INTO AIKEN STREET TURN LEFT ON NELSON MANDELA DRIVE THEN RIGHT INTO RYDER STREET PROCEED INTO PORT SHEPSTONE TAXI RANK AND RETURN BACK USING THE SAME ROUTES AS DESCRIBED.

### 12.9 MURCHISON (ORIBI FLATS) TO PORT SHEPSTONE



### 12.10 MURCHISON (MADAKANE) TO PORT SHEPSTONE



LGKZNG13-2017-JUL REGION: ALL

1) Application Number: APP0081675

Applicant: ZD GCABA
 ID NO. 6306235643082

Association: ZAMUKUKHANYA TAXI OWNERS

**ASSOCIATION** 

2) Gazette Number: LGKZNG13-2017-JUL

4) Applicant Address: P O BOX 2141 SARTAN ROAD KWAZULU NATAL

4250

5) Existing Licence Holder: NOT APPLICABLE

**ID NO.** NOT APPLICABLE

6) Existing Licence Holder Address: NOT APPLICABLE

7) Type of application: ADD AUTHORISATIONS/ROUTES

Vehicle Type: NOT AVAILABLE

8) Operating Licence Number: LGKZN1003000760

**10)** 1 X 15 (SEATED) + 0 (STANDING)

11) Region: UGU-OGWINI

12.1 MURCHISON (JESUS) TO PORT SHEPSTONE

FROM MURCHISON TAXI RANK TURN LEFT INTO MAIN HARDING ROAD AND TURN LEFT INTO KWANGWABE PROCEEDING INTO JESUS LOCATION PICK AND DROP INTO SASTI ROAD AND TURN LEFT INTO DAIRY ROAD CROSS P464 INTO PROTEA ROAD THEN TURN LEFT INTO NELSON MANDELA DRIVE PICK AND DROP ALONG THE WAY TURN RIGHT INTO RYDER STREET ANOTHER RIGHT INTO DENNIS SHEPSTONE ROAD AND LEFT INTO CORNER STREET PROCEED AND TURN RIGHT INTO BAZLEY CROSS R102 AND TURN LEFT INTO SINCLAIR ROAD PICK AND DROP INTO ORIBI PLAZA THEN PROCEED INTO AIKEN STREET TURN LEFT ON NELSON MANDELA DRIVE THEN RIGHT INTO RYDER STREET PROCEED INTO PORT SHEPSTONE TAXI RANK AND RETURN BACK USING THE SAME ROUTES AS DESCRIBED.

**12.2** MURCHISON TO (MBOTSHA) TO PORT SHEPSTONE (ALTERNATIVE)

FROM MURCHISON TAXI RANK TURN LEFT INTO MAIN HARDING ROAD AND TURN RIGHT INTO D1014 PICK AND DROP PROCEED INTO MBOTSHA PASSING MGANKA AND TURN BACK INTO MAIN HARDING ROAD PROCEED INTO MARBURG TURN LEFT INTO NELSON MANDELA DRIVE AND PICK AND DROP ALONG THE WAY TURN RIGHT INTO RYDER STREET ANOTHER RIGHT INTO DENNIS SHEPSTONE ROAD AND LEFT INTO CORNER STREET PROCEED AND TURN RIGHT INTO BAZLEY CROSS R102 AND TURN LEFT INTO SINCLAIR ROAD PICK AND DROP INTO ORIBI PLAZA THEN PROCEED INTO AIKEN STREET TURN LEFT ON NELSON MANDELA DRIVE THEN RIGHT INTO RYDER STREET PROCEED INTO PORT SHEPSTONE TAXI RANK AND RETURN BACK USING THE SAME ROUTES AS DESCRIBED.

12.3 MURCHISON TO IZINGOLWENI.

MURCHISON TAXI RANK TURN RIGHT INTO MAIN HARDING ROAD AND PROCEED ALONG MAIN HARDING ROAD DROP ALONG THE WAY TURN LEFT INTO IZINGOLWENI AND RIGHT P284 IZINGOLWENI TAXI RANK. RETURN BACK WITH NO PASSENGER USING THE SAME ROUTES AS DESCRIBED.

**12.4** MURCHISON TO PORT SHEPSTONE

FROM MURCHISON TAXI RANK TURN LEFT INTO MAIN HARDING ROAD PICK AND DROP MAVESHE, CROSS ROADS, NKONKA, KWASTHOLE, KING, MASHEMBENI, GANYAZA, NDUNENI, NOBAMBA, JOJI, ABC, NGWABE, NYENYEZI, MERLEWOOD, MARBURG PROCEED ALONG TURN LEFT INTO NELSON MANDELA DRIVE PICK AND DROP ALONG THE WAY TURN RIGHT INTO RYDER STREET ANOTHER RIGHT INTO DENNIS SHEPSTONE ROAD AND LEFT INTO CORNER STREET PROCEED AND TURN RIGHT INTO BAZLEY CROSS R102 AND TURN LEFT INTO SINCLAIR ROAD PICK AND DROP INTO ORIBI PLAZA THEN PROCEED INTO AIKEN STREET TURN LEFT ON NELSON MANDELA DRIVE THEN RIGHT INTO RYDER STREET PORT SHEPSTONE TAXI RANK AND RETURN BACK USING THE SAME ROUTES AS DESCRIBED WITH PASSENGERS.



### 12.5 MURCHISON (ILLOVO MILLS) TO PORT SHEPSTONE

FROM MURCHISON TAXI RANK LEFT INTO MAIN HARDING ROAD PROCEED INTO MARBURG PICK AND DROP TURN LEFT INTO LEFT INTO P464 PROCEED INTO ILLOVO MILLS AND TURN LEFT INTO PELICAN ROAD AND TURN RIGHT INTO ALBERSVILLE ROAD AND LEFT INTO MEMORIAL ROAD PROCEED INTO REYNOLDS STREET AND TURN RIGHT INTO NELSON MANDELA DRIVE PICK AND DROP ALONG THE WAY TURN RIGHT INTO RYDER STREET ANOTHER RIGHT INTO DENNIS SHEPSTONE ROAD AND LEFT INTO CORNER STREET PROCEED AND TURN RIGHT INTO BAZLEY CROSS R102 AND TURN LEFT INTO SINCLAIR ROAD PICK AND DROP INTO ORIBI PLAZA THEN PROCEED INTO AIKEN STREET TURN LEFT INTO -NELSON MANDELA DRIVE THEN RIGHT INTO RYDER STREET PROCEED INTO PORT SHEPSTONE TAXI RANK AND RETURN BACK USING THE SAME ROUTES AS DESCRIBED.

### **12.6** MURCHISON (MKHOLOMBE) TO PORT SHEPSTONE

FROM MURCHISON TAXI RANK TURN LEFT INTO MAIN HARDING ROAD AND TURN LEFT INTO MKHOLOMBE RETURN BACK INTO CROSS MAIN HARDING ROAD INTO PALM ROAD (MERLEWOOD) AND TURN RIGHT (UNKNOWN ROAD) BACK INTO MAIN HARDING ROAD PROCEED TO PASS MARBURG AND TURN LEFT INTO NELSON MANDELA DRIVE PICK AND DROP ALONG THE WAY TURN RIGHT INTO RYDER STREET ANOTHER RIGHT INTO DENNIS SHEPSTONE ROAD AND LEFT INTO CORNER STREET PROCEED AND TURN RIGHT INTO BAZLEY CROSS R102 AND TURN LEFT INTO SINCLAIR ROAD PICK AND DROP INTO ORIBI PLAZA THEN PROCEED INTO AIKEN STREET TURN LEFT ON NELSON MANDELA DRIVE THEN RIGHT INTO RYDER STREET PROCEED INTO PORT SHEPSTONE TAXI RANK AND RETURN BACK USING THE SAME ROUTES AS DESCRIBED.

#### 12.7 MURCHISON TO MARGATE

FROM MURCHISON TAXI RANK TURN LEFT INTO MAIN HARDING ROAD PROCEED AND TURN RIGHT INTO R620 (MARINE DRIVE) PICK AND DROP, UGU MUNICIPALITY, CRESTON COLLEGE, MCDONALD FARM, THE TYDES, TYNERS TURN RIGHT INTO P55 AND PROCEED INTO SOUTH COAST MALL AND TURN BACK INTO P55 TURN RIGHT INTO R102 MARINE DRIVE PROCEED INTO SHELLY BEACH PICK AND DROP ST MICHAEL, UVONGO, SEA SLOPES, MANABA, TURN LEFT NKONGWENI TURN RIGHT INTO MARGATE POLICE STATION AND TURN LEFT INTOMARGATE TAXI RANK AND RETURN BACK USING THE SAME ROUTES AS DESCRIBED WITH PASSENGERS.

# 12.8 MURCHISON (REHOBOTH) TO PORT SHEPSTONE

FROM MURCHISON TAXI RANK TURN RIGHT INTO MAIN HARDING ROAD AND TURN RIGHT INTO D412 ESPERANZER DRIVE PICK AND DROP TO REHOBOTH AND RETURN BACK INTO MAIN HARDING ROAD PROCEED TO MARBURG AND TURN LEFT INTO NELSON MANDELA DRIVE PICK AND DROP ALONG THE WAY TURN RIGHT INTO RYDER STREET ANOTHER RIGHT INTO DENNIS SHEPSTONE ROAD AND LEFT INTO CORNER STREET PROCEED AND TURN PROCEED TO PASS MARBURG AND TURN LEFT INTO NELSON MANDELA DRIVE PICK AND DROP ALONG THE WAY TURN RIGHT INTO RYDER STREET ANOTHER RIGHT INTO DENNIS SHEPSTONE ROAD AND LEFT INTO CORNER STREET PROCEED AND TURN RIGHT INTO BAZLEY CROSS R102 AND TURN LEFT INTO SINCLAIR ROAD PICK AND DROP INTO ORIBI PLAZA THEN PROCEED INTO AIKEN STREET TURN LEFT ON NELSON MANDELA DRIVE THEN RIGHT INTO RYDER STREET PROCEED INTO PORT SHEPSTONE TAXI RANK AND RETURN BACK USING THE SAME ROUTES AS DESCRIBED.

### 12.9 MURCHISON (ORIBI FLATS) TO PORT SHEPSTONE



REGION: ALL

## 12.10 MURCHISON (MADAKANE) TO PORT SHEPSTONE



LGKZNG13-2017-JUL REGION: ALL

1) Application Number: APP0081677

3) Applicant: ZD GCABA ID NO. 6306235643082

Association: ZAMUKUKHANYA TAXI OWNERS

**ASSOCIATION** 

2) Gazette Number: LGKZNG13-2017-JUL

4) Applicant Address: P O BOX 2141 SARTAN ROAD KWAZULU NATAL

4250

5) Existing Licence Holder: NOT APPLICABLE

**ID NO.** NOT APPLICABLE

6) Existing Licence Holder Address:

NOT APPLICABLE

7) Type of application: ADD AUTHORISATIONS/ROUTES

8) Operating Licence Number: LKNKZN0110428

9) Vehicle Type: NOT AVAILABLE

11) Region: UGU-OGWINI

**10)** 1 X 15 (SEATED) + 0 (STANDING)

12.1 MURCHISON (JESUS) TO PORT SHEPSTONE

FROM MURCHISON TAXI RANK TURN LEFT INTO MAIN HARDING ROAD AND TURN LEFT INTO KWANGWABE PROCEEDING INTO JESUS LOCATION PICK AND DROP INTO SASTI ROAD AND TURN LEFT INTO DAIRY ROAD CROSS P464 INTO PROTEA ROAD THEN TURN LEFT INTO NELSON MANDELA DRIVE PICK AND DROP ALONG THE WAY TURN RIGHT INTO RYDER STREET ANOTHER RIGHT INTO DENNIS SHEPSTONE ROAD AND LEFT INTO CORNER STREET PROCEED AND TURN RIGHT INTO BAZLEY CROSS R102 AND TURN LEFT INTO SINCLAIR ROAD PICK AND DROP INTO ORIBI PLAZA THEN PROCEED INTO AIKEN STREET TURN LEFT ON NELSON MANDELA DRIVE THEN RIGHT INTO RYDER STREET PROCEED INTO PORT SHEPSTONE TAXI RANK AND RETURN BACK USING THE SAME ROUTES AS DESCRIBED.

**12.2** MURCHISON TO (MBOTSHA) TO PORT SHEPSTONE (ALTERNATIVE)

FROM MURCHISON TAXI RANK TURN LEFT INTO MAIN HARDING ROAD AND TURN RIGHT INTO D1014 PICK AND DROP PROCEED INTO MBOTSHA PASSING MGANKA AND TURN BACK INTO MAIN HARDING ROAD PROCEED INTO MARBURG TURN LEFT INTO NELSON MANDELA DRIVE AND PICK AND DROP ALONG THE WAY TURN RIGHT INTO RYDER STREET ANOTHER RIGHT INTO DENNIS SHEPSTONE ROAD AND LEFT INTO CORNER STREET PROCEED AND TURN RIGHT INTO BAZLEY CROSS R102 AND TURN LEFT INTO SINCLAIR ROAD PICK AND DROP INTO ORIBI PLAZA THEN PROCEED INTO AIKEN STREET TURN LEFT ON NELSON MANDELA DRIVE THEN RIGHT INTO RYDER STREET PROCEED INTO PORT SHEPSTONE TAXI RANK AND RETURN BACK USING THE SAME ROUTES AS DESCRIBED.

12.3 MURCHISON TO IZINGOLWENI.

MURCHISON TAXI RANK TURN RIGHT INTO MAIN HARDING ROAD AND PROCEED ALONG MAIN HARDING ROAD DROP ALONG THE WAY TURN LEFT INTO IZINGOLWENI AND RIGHT P284 IZINGOLWENI TAXI RANK. RETURN BACK WITH NO PASSENGER USING THE SAME ROUTES AS DESCRIBED.

12.4 MURCHISON TO PORT SHEPSTONE

FROM MURCHISON TAXI RANK TURN LEFT INTO MAIN HARDING ROAD PICK AND DROP MAVESHE, CROSS ROADS, NKONKA, KWASTHOLE, KING, MASHEMBENI, GANYAZA, NDUNENI, NOBAMBA, JOJI, ABC, NGWABE, NYENYEZI, MERLEWOOD, MARBURG PROCEED ALONG TURN LEFT INTO NELSON MANDELA DRIVE PICK AND DROP ALONG THE WAY TURN RIGHT INTO RYDER STREET ANOTHER RIGHT INTO DENNIS SHEPSTONE ROAD AND LEFT INTO CORNER STREET PROCEED AND TURN RIGHT INTO BAZLEY CROSS R102 AND TURN LEFT INTO SINCLAIR ROAD PICK AND DROP INTO ORIBI PLAZA THEN PROCEED INTO AIKEN STREET TURN LEFT ON NELSON MANDELA DRIVE THEN RIGHT INTO RYDER STREET PORT SHEPSTONE TAXI RANK AND RETURN BACK USING THE SAME ROUTES AS DESCRIBED

WITH PASSENGERS.



REGION: ALL

### 12.5 MURCHISON (ILLOVO MILLS) TO PORT SHEPSTONE

FROM MURCHISON TAXI RANK LEFT INTO MAIN HARDING ROAD PROCEED INTO MARBURG PICK AND DROP TURN LEFT INTO LEFT INTO P464 PROCEED INTO ILLOVO MILLS AND TURN LEFT INTO PELICAN ROAD AND TURN RIGHT INTO ALBERSVILLE ROAD AND LEFT INTO MEMORIAL ROAD PROCEED INTO REYNOLDS STREET AND TURN RIGHT INTO NELSON MANDELA DRIVE PICK AND DROP ALONG THE WAY TURN RIGHT INTO RYDER STREET ANOTHER RIGHT INTO DENNIS SHEPSTONE ROAD AND LEFT INTO CORNER STREET PROCEED AND TURN RIGHT INTO BAZLEY CROSS R102 AND TURN LEFT INTO SINCLAIR ROAD PICK AND DROP INTO ORIBI PLAZA THEN PROCEED INTO AIKEN STREET TURN LEFT INTO -NELSON MANDELA DRIVE THEN RIGHT INTO RYDER STREET PROCEED INTO PORT SHEPSTONE TAXI RANK AND RETURN BACK USING THE SAME ROUTES AS DESCRIBED.

### 12.6 MURCHISON (MKHOLOMBE) TO PORT SHEPSTONE

FROM MURCHISON TAXI RANK TURN LEFT INTO MAIN HARDING ROAD AND TURN LEFT INTO MKHOLOMBE RETURN BACK INTO CROSS MAIN HARDING ROAD INTO PALM ROAD (MERLEWOOD) AND TURN RIGHT (UNKNOWN ROAD) BACK INTO MAIN HARDING ROAD PROCEED TO PASS MARBURG AND TURN LEFT INTO NELSON MANDELA DRIVE PICK AND DROP ALONG THE WAY TURN RIGHT INTO RYDER STREET ANOTHER RIGHT INTO DENNIS SHEPSTONE ROAD AND LEFT INTO CORNER STREET PROCEED AND TURN RIGHT INTO BAZLEY CROSS R102 AND TURN LEFT INTO SINCLAIR ROAD PICK AND DROP INTO ORIBI PLAZA THEN PROCEED INTO AIKEN STREET TURN LEFT ON NELSON MANDELA DRIVE THEN RIGHT INTO RYDER STREET PROCEED INTO PORT SHEPSTONE TAXI RANK AND RETURN BACK USING THE SAME ROUTES AS DESCRIBED.

#### 12.7 MURCHISON TO MARGATE

FROM MURCHISON TAXI RANK TURN LEFT INTO MAIN HARDING ROAD PROCEED AND TURN RIGHT INTO R620 (MARINE DRIVE) PICK AND DROP, UGU MUNICIPALITY, CRESTON COLLEGE, MCDONALD FARM, THE TYDES, TYNERS TURN RIGHT INTO P55 AND PROCEED INTO SOUTH COAST MALL AND TURN BACK INTO P55 TURN RIGHT INTO R102 MARINE DRIVE PROCEED INTO SHELLY BEACH PICK AND DROP ST MICHAEL, UVONGO, SEA SLOPES, MANABA, TURN LEFT NKONGWENI TURN RIGHT INTO MARGATE POLICE STATION AND TURN LEFT INTOMARGATE TAXI RANK AND RETURN BACK USING THE SAME ROUTES AS DESCRIBED WITH PASSENGERS.

# 12.8 MURCHISON (REHOBOTH) TO PORT SHEPSTONE

FROM MURCHISON TAXI RANK TURN RIGHT INTO MAIN HARDING ROAD AND TURN RIGHT INTO D412 ESPERANZER DRIVE PICK AND DROP TO REHOBOTH AND RETURN BACK INTO MAIN HARDING ROAD PROCEED TO MARBURG AND TURN LEFT INTO NELSON MANDELA DRIVE PICK AND DROP ALONG THE WAY TURN RIGHT INTO RYDER STREET ANOTHER RIGHT INTO DENNIS SHEPSTONE ROAD AND LEFT INTO CORNER STREET PROCEED AND TURN PROCEED TO PASS MARBURG AND TURN LEFT INTO NELSON MANDELA DRIVE PICK AND DROP ALONG THE WAY TURN RIGHT INTO RYDER STREET ANOTHER RIGHT INTO DENNIS SHEPSTONE ROAD AND LEFT INTO CORNER STREET PROCEED AND TURN RIGHT INTO BAZLEY CROSS R102 AND TURN LEFT INTO SINCLAIR ROAD PICK AND DROP INTO ORIBI PLAZA THEN PROCEED INTO AIKEN STREET TURN LEFT ON NELSON MANDELA DRIVE THEN RIGHT INTO RYDER STREET PROCEED INTO PORT SHEPSTONE TAXI RANK AND RETURN BACK USING THE SAME ROUTES AS DESCRIBED.

### 12.9 MURCHISON (ORIBI FLATS) TO PORT SHEPSTONE



### 12.10 MURCHISON (MADAKANE) TO PORT SHEPSTONE



LGKZNG13-2017-JUL REGION: ALL

1) Application Number: APP0081681

 Applicant: DS SOSIBO ID NO. 6310095421084

Association: ZAMUKUKHANYA TAXI OWNERS

**ASSOCIATION** 

2) Gazette Number: LGKZNG13-2017-JUL

4) Applicant Address: P O BOX 1728 SARTAN ROAD KWAZULU NATAL

4250

5) Existing Licence Holder: NOT APPLICABLE

**ID NO. NOT APPLICABLE** 

6) Existing Licence Holder Address: NOT APPLICABLE

7) Type of application: ADD AUTHORISATIONS/ROUTES

9) Vehicle Type: NOT AVAILABLE

8) Operating Licence Number: LGKZN1003000820

**10)** 1 X 15 (SEATED) + 0 (STANDING)

11) Region: UGU-OGWINI

12.1 MURCHISON (JESUS) TO PORT SHEPSTONE

FROM MURCHISON TAXI RANK TURN LEFT INTO MAIN HARDING ROAD AND TURN LEFT INTO KWANGWABE PROCEEDING INTO JESUS LOCATION PICK AND DROP INTO SASTI ROAD AND TURN LEFT INTO DAIRY ROAD CROSS P464 INTO PROTEA ROAD THEN TURN LEFT INTO NELSON MANDELA DRIVE PICK AND DROP ALONG THE WAY TURN RIGHT INTO RYDER STREET ANOTHER RIGHT INTO DENNIS SHEPSTONE ROAD AND LEFT INTO CORNER STREET PROCEED AND TURN RIGHT INTO BAZLEY CROSS R102 AND TURN LEFT INTO SINCLAIR ROAD PICK AND DROP INTO ORIBI PLAZA THEN PROCEED INTO AIKEN STREET TURN LEFT ON NELSON MANDELA DRIVE THEN RIGHT INTO RYDER STREET PROCEED INTO PORT SHEPSTONE TAXI RANK AND RETURN BACK USING THE SAME ROUTES AS DESCRIBED.

**12.2** MURCHISON TO (MBOTSHA) TO PORT SHEPSTONE (ALTERNATIVE)

FROM MURCHISON TAXI RANK TURN LEFT INTO MAIN HARDING ROAD AND TURN RIGHT INTO D1014 PICK AND DROP PROCEED INTO MBOTSHA PASSING MGANKA AND TURN BACK INTO MAIN HARDING ROAD PROCEED INTO MARBURG TURN LEFT INTO NELSON MANDELA DRIVE AND PICK AND DROP ALONG THE WAY TURN RIGHT INTO RYDER STREET ANOTHER RIGHT INTO DENNIS SHEPSTONE ROAD AND LEFT INTO CORNER STREET PROCEED AND TURN RIGHT INTO BAZLEY CROSS R102 AND TURN LEFT INTO SINCLAIR ROAD PICK AND DROP INTO ORIBI PLAZA THEN PROCEED INTO AIKEN STREET TURN LEFT ON NELSON MANDELA DRIVE THEN RIGHT INTO RYDER STREET PROCEED INTO PORT SHEPSTONE TAXI RANK AND RETURN BACK USING THE SAME ROUTES AS DESCRIBED.

12.3 MURCHISON TO IZINGOLWENI.

MURCHISON TAXI RANK TURN RIGHT INTO MAIN HARDING ROAD AND PROCEED ALONG MAIN HARDING ROAD DROP ALONG THE WAY TURN LEFT INTO IZINGOLWENI AND RIGHT P284 IZINGOLWENI TAXI RANK. RETURN BACK WITH NO PASSENGER USING THE SAME ROUTES AS DESCRIBED.

**12.4** MURCHISON TO PORT SHEPSTONE

FROM MURCHISON TAXI RANK TURN LEFT INTO MAIN HARDING ROAD PICK AND DROP MAVESHE, CROSS ROADS, NKONKA, KWASTHOLE, KING, MASHEMBENI, GANYAZA, NDUNENI, NOBAMBA, JOJI, ABC, NGWABE, NYENYEZI, MERLEWOOD, MARBURG PROCEED ALONG TURN LEFT INTO NELSON MANDELA DRIVE PICK AND DROP ALONG THE WAY TURN RIGHT INTO RYDER STREET ANOTHER RIGHT INTO DENNIS SHEPSTONE ROAD AND LEFT INTO CORNER STREET PROCEED AND TURN RIGHT INTO BAZLEY CROSS R102 AND TURN LEFT INTO SINCLAIR ROAD PICK AND DROP INTO ORIBI PLAZA THEN PROCEED INTO AIKEN STREET TURN LEFT ON NELSON MANDELA DRIVE THEN RIGHT INTO RYDER STREET PORT SHEPSTONE TAXI RANK AND RETURN BACK USING THE SAME ROUTES AS DESCRIBED

WITH PASSENGERS.



### 12.5 MURCHISON (ILLOVO MILLS) TO PORT SHEPSTONE

FROM MURCHISON TAXI RANK LEFT INTO MAIN HARDING ROAD PROCEED INTO MARBURG PICK AND DROP TURN LEFT INTO LEFT INTO P464 PROCEED INTO ILLOVO MILLS AND TURN LEFT INTO PELICAN ROAD AND TURN RIGHT INTO ALBERSVILLE ROAD AND LEFT INTO MEMORIAL ROAD PROCEED INTO REYNOLDS STREET AND TURN RIGHT INTO NELSON MANDELA DRIVE PICK AND DROP ALONG THE WAY TURN RIGHT INTO RYDER STREET ANOTHER RIGHT INTO DENNIS SHEPSTONE ROAD AND LEFT INTO CORNER STREET PROCEED AND TURN RIGHT INTO BAZLEY CROSS R102 AND TURN LEFT INTO SINCLAIR ROAD PICK AND DROP INTO ORIBI PLAZA THEN PROCEED INTO AIKEN STREET TURN LEFT INTO -NELSON MANDELA DRIVE THEN RIGHT INTO RYDER STREET PROCEED INTO PORT SHEPSTONE TAXI RANK AND RETURN BACK USING THE SAME ROUTES AS DESCRIBED.

### **12.6** MURCHISON (MKHOLOMBE) TO PORT SHEPSTONE

FROM MURCHISON TAXI RANK TURN LEFT INTO MAIN HARDING ROAD AND TURN LEFT INTO MKHOLOMBE RETURN BACK INTO CROSS MAIN HARDING ROAD INTO PALM ROAD (MERLEWOOD) AND TURN RIGHT (UNKNOWN ROAD) BACK INTO MAIN HARDING ROAD PROCEED TO PASS MARBURG AND TURN LEFT INTO NELSON MANDELA DRIVE PICK AND DROP ALONG THE WAY TURN RIGHT INTO RYDER STREET ANOTHER RIGHT INTO DENNIS SHEPSTONE ROAD AND LEFT INTO CORNER STREET PROCEED AND TURN RIGHT INTO BAZLEY CROSS R102 AND TURN LEFT INTO SINCLAIR ROAD PICK AND DROP INTO ORIBI PLAZA THEN PROCEED INTO AIKEN STREET TURN LEFT ON NELSON MANDELA DRIVE THEN RIGHT INTO RYDER STREET PROCEED INTO PORT SHEPSTONE TAXI RANK AND RETURN BACK USING THE SAME ROUTES AS DESCRIBED.

#### 12.7 MURCHISON TO MARGATE

FROM MURCHISON TAXI RANK TURN LEFT INTO MAIN HARDING ROAD PROCEED AND TURN RIGHT INTO R620 (MARINE DRIVE) PICK AND DROP, UGU MUNICIPALITY, CRESTON COLLEGE, MCDONALD FARM, THE TYDES, TYNERS TURN RIGHT INTO P55 AND PROCEED INTO SOUTH COAST MALL AND TURN BACK INTO P55 TURN RIGHT INTO R102 MARINE DRIVE PROCEED INTO SHELLY BEACH PICK AND DROP ST MICHAEL, UVONGO, SEA SLOPES, MANABA, TURN LEFT NKONGWENI TURN RIGHT INTO MARGATE POLICE STATION AND TURN LEFT INTOMARGATE TAXI RANK AND RETURN BACK USING THE SAME ROUTES AS DESCRIBED WITH PASSENGERS.

# 12.8 MURCHISON (REHOBOTH) TO PORT SHEPSTONE

FROM MURCHISON TAXI RANK TURN RIGHT INTO MAIN HARDING ROAD AND TURN RIGHT INTO D412 ESPERANZER DRIVE PICK AND DROP TO REHOBOTH AND RETURN BACK INTO MAIN HARDING ROAD PROCEED TO MARBURG AND TURN LEFT INTO NELSON MANDELA DRIVE PICK AND DROP ALONG THE WAY TURN RIGHT INTO RYDER STREET ANOTHER RIGHT INTO DENNIS SHEPSTONE ROAD AND LEFT INTO CORNER STREET PROCEED AND TURN PROCEED TO PASS MARBURG AND TURN LEFT INTO NELSON MANDELA DRIVE PICK AND DROP ALONG THE WAY TURN RIGHT INTO RYDER STREET ANOTHER RIGHT INTO DENNIS SHEPSTONE ROAD AND LEFT INTO CORNER STREET PROCEED AND TURN RIGHT INTO BAZLEY CROSS R102 AND TURN LEFT INTO SINCLAIR ROAD PICK AND DROP INTO ORIBI PLAZA THEN PROCEED INTO AIKEN STREET TURN LEFT ON NELSON MANDELA DRIVE THEN RIGHT INTO RYDER STREET PROCEED INTO PORT SHEPSTONE TAXI RANK AND RETURN BACK USING THE SAME ROUTES AS DESCRIBED.

### 12.9 MURCHISON (ORIBI FLATS) TO PORT SHEPSTONE



**REGION: ALL** 

### 12.10 MURCHISON (MADAKANE) TO PORT SHEPSTONE



LGKZNG13-2017-JUL **REGION: ALL** 

1) **Application Number: APP0081703** 

3) Applicant: BJ HLUBI ID NO. 4706245583081

Association: ZAMUKUKHANYA TAXI OWNERS

**ASSOCIATION** 

2) Gazette Number: LGKZNG13-2017-JUL

4) **Applicant Address:** P O BOX 2069 PORT SHEPSTONE KWAZULU NATAL

Existing Licence Holder: NOT APPLICABLE 5)

**ID NO. NOT APPLICABLE** 

6) **Existing Licence Holder Address:** NOT APPLICABLE

Type of application: ADD AUTHORISATIONS/ROUTES 7)

Vehicle Type: MINIBUS

**Operating Licence Number:** 8) LGKZN1003000172

10) 1 X 15 (SEATED) + 0 (STANDING)

11) Region: UGU-OGWINI

12.1 MURCHISON (JESUS) TO PORT SHEPSTONE

> FROM MURCHISON TAXI RANK TURN LEFT INTO MAIN HARDING ROAD AND TURN LEFT INTO KWANGWABE PROCEEDING INTO JESUS LOCATION PICK AND DROP INTO SASTI ROAD AND TURN LEFT INTO DAIRY ROAD CROSS P464 INTO PROTEA ROAD THEN TURN LEFT INTO NELSON MANDELA DRIVE PICK AND DROP ALONG THE WAY TURN RIGHT INTO RYDER STREET ANOTHER RIGHT INTO DENNIS SHEPSTONE ROAD AND LEFT INTO CORNER STREET PROCEED AND TURN RIGHT INTO BAZLEY CROSS R102 AND TURN LEFT INTO SINCLAIR ROAD PICK AND DROP INTO ORIBI PLAZA THEN PROCEED INTO AIKEN STREET TURN LEFT ON NELSON MANDELA DRIVE THEN RIGHT INTO RYDER STREET PROCEED INTO PORT SHEPSTONE TAXI RANK AND RETURN BACK USING THE SAME ROUTES AS DESCRIBED.

12.2 MURCHISON TO (MBOTSHA) TO PORT SHEPSTONE (ALTERNATIVE)

> FROM MURCHISON TAXI RANK TURN LEFT INTO MAIN HARDING ROAD AND TURN RIGHT INTO D1014 PICK AND DROP PROCEED INTO MBOTSHA PASSING MGANKA AND TURN BACK INTO MAIN HARDING ROAD PROCEED INTO MARBURG TURN LEFT INTO NELSON MANDELA DRIVE AND PICK AND DROP ALONG THE WAY TURN RIGHT INTO RYDER STREET ANOTHER RIGHT INTO DENNIS SHEPSTONE ROAD AND LEFT INTO CORNER STREET PROCEED AND TURN RIGHT INTO BAZLEY CROSS R102 AND TURN LEFT INTO SINCLAIR ROAD PICK AND DROP INTO ORIBI PLAZA THEN PROCEED INTO AIKEN STREET TURN LEFT ON NELSON MANDELA DRIVE THEN RIGHT INTO RYDER STREET PROCEED INTO PORT SHEPSTONE TAXI RANK AND RETURN BACK USING THE SAME ROUTES AS DESCRIBED.

12.3 MURCHISON TO IZINGOLWENI.

MURCHISON TAXI RANK TURN RIGHT INTO MAIN HARDING ROAD AND PROCEED ALONG MAIN HARDING ROAD DROP ALONG THE WAY TURN LEFT INTO IZINGOLWENI AND RIGHT P284 IZINGOLWENI TAXI RANK. RETURN BACK WITH NO PASSENGER USING THE SAME ROUTES AS DESCRIBED.

12.4 MURCHISON TO PORT SHEPSTONE

> FROM MURCHISON TAXI RANK TURN LEFT INTO MAIN HARDING ROAD PICK AND DROP MAVESHE, CROSS ROADS, NKONKA, KWASTHOLE, KING, MASHEMBENI, GANYAZA, NDUNENI, NOBAMBA, JOJI, ABC, NGWABE, NYENYEZI, MERLEWOOD, MARBURG PROCEED ALONG TURN LEFT INTO NELSON MANDELA DRIVE PICK AND DROP ALONG THE WAY TURN RIGHT INTO RYDER STREET ANOTHER RIGHT INTO DENNIS SHEPSTONE ROAD AND LEFT INTO CORNER STREET PROCEED AND TURN RIGHT INTO BAZLEY CROSS R102 AND TURN LEFT INTO SINCLAIR ROAD PICK AND DROP INTO ORIBI PLAZA THEN PROCEED INTO AIKEN STREET TURN LEFT ON NELSON MANDELA DRIVE THEN RIGHT INTO RYDER STREET PORT SHEPSTONE TAXI RANK AND RETURN BACK USING THE SAME ROUTES AS DESCRIBED

WITH PASSENGERS.



GAZETTE LGKZNG13-2017-JUL

REGION: ALL

#### 12.5 MURCHISON (ILLOVO MILLS) TO PORT SHEPSTONE

FROM MURCHISON TAXI RANK LEFT INTO MAIN HARDING ROAD PROCEED INTO MARBURG PICK AND DROP TURN LEFT INTO LEFT INTO P464 PROCEED INTO ILLOVO MILLS AND TURN LEFT INTO PELICAN ROAD AND TURN RIGHT INTO ALBERSVILLE ROAD AND LEFT INTO MEMORIAL ROAD PROCEED INTO REYNOLDS STREET AND TURN RIGHT INTO NELSON MANDELA DRIVE PICK AND DROP ALONG THE WAY TURN RIGHT INTO RYDER STREET ANOTHER RIGHT INTO DENNIS SHEPSTONE ROAD AND LEFT INTO CORNER STREET PROCEED AND TURN RIGHT INTO BAZLEY CROSS R102 AND TURN LEFT INTO SINCLAIR ROAD PICK AND DROP INTO ORIBI PLAZA THEN PROCEED INTO AIKEN STREET TURN LEFT INTO -NELSON MANDELA DRIVE THEN RIGHT INTO RYDER STREET PROCEED INTO PORT SHEPSTONE TAXI RANK AND RETURN BACK USING THE SAME ROUTES AS DESCRIBED.

### 12.6 MURCHISON (MKHOLOMBE) TO PORT SHEPSTONE

FROM MURCHISON TAXI RANK TURN LEFT INTO MAIN HARDING ROAD AND TURN LEFT INTO MKHOLOMBE RETURN BACK INTO CROSS MAIN HARDING ROAD INTO PALM ROAD (MERLEWOOD) AND TURN RIGHT (UNKNOWN ROAD) BACK INTO MAIN HARDING ROAD PROCEED TO PASS MARBURG AND TURN LEFT INTO NELSON MANDELA DRIVE PICK AND DROP ALONG THE WAY TURN RIGHT INTO RYDER STREET ANOTHER RIGHT INTO DENNIS SHEPSTONE ROAD AND LEFT INTO CORNER STREET PROCEED AND TURN RIGHT INTO BAZLEY CROSS R102 AND TURN LEFT INTO SINCLAIR ROAD PICK AND DROP INTO ORIBI PLAZA THEN PROCEED INTO AIKEN STREET TURN LEFT ON NELSON MANDELA DRIVE THEN RIGHT INTO RYDER STREET PROCEED INTO PORT SHEPSTONE TAXI RANK AND RETURN BACK USING THE SAME ROUTES AS DESCRIBED.

### 12.7 MURCHISON TO MARGATE

FROM MURCHISON TAXI RANK TURN LEFT INTO MAIN HARDING ROAD PROCEED AND TURN RIGHT INTO R620 (MARINE DRIVE) PICK AND DROP, UGU MUNICIPALITY, CRESTON COLLEGE, MCDONALD FARM, THE TYDES, TYNERS TURN RIGHT INTO P55 AND PROCEED INTO SOUTH COAST MALL AND TURN BACK INTO P55 TURN RIGHT INTO R102 MARINE DRIVE PROCEED INTO SHELLY BEACH PICK AND DROP ST MICHAEL, UVONGO, SEA SLOPES, MANABA, TURN LEFT NKONGWENI TURN RIGHT INTO MARGATE POLICE STATION AND TURN LEFT INTOMARGATE TAXI RANK AND RETURN BACK USING THE SAME ROUTES AS DESCRIBED WITH PASSENGERS.

## 12.8 MURCHISON (REHOBOTH) TO PORT SHEPSTONE

FROM MURCHISON TAXI RANK TURN RIGHT INTO MAIN HARDING ROAD AND TURN RIGHT INTO D412 ESPERANZER DRIVE PICK AND DROP TO REHOBOTH AND RETURN BACK INTO MAIN HARDING ROAD PROCEED TO MARBURG AND TURN LEFT INTO NELSON MANDELA DRIVE PICK AND DROP ALONG THE WAY TURN RIGHT INTO RYDER STREET ANOTHER RIGHT INTO DENNIS SHEPSTONE ROAD AND LEFT INTO CORNER STREET PROCEED AND TURN PROCEED TO PASS MARBURG AND TURN LEFT INTO NELSON MANDELA DRIVE PICK AND DROP ALONG THE WAY TURN RIGHT INTO RYDER STREET ANOTHER RIGHT INTO DENNIS SHEPSTONE ROAD AND LEFT INTO CORNER STREET PROCEED AND TURN RIGHT INTO BAZLEY CROSS R102 AND TURN LEFT INTO SINCLAIR ROAD PICK AND DROP INTO ORIBI PLAZA THEN PROCEED INTO AIKEN STREET TURN LEFT ON NELSON MANDELA DRIVE THEN RIGHT INTO RYDER STREET PROCEED INTO PORT SHEPSTONE TAXI RANK AND RETURN BACK USING THE SAME ROUTES AS DESCRIBED.

#### 12.9 MURCHISON (ORIBI FLATS) TO PORT SHEPSTONE

FROM MURCHISON TAXI RANK TURN LEFT INTO MAIN HARDING ROAD AND TURN LEFT INTO P262 ORIBI FLATS PICK AND DROP PROCEED TO IDWALA MILLS AND RETURN AND TURN LEFT INTO MAIN HARDING ROAD PROCEED TO MARBURG TURN LEFT TO NELSON MANDELA DRIVE



GAZETTE
LGKZNG13-2017-JUL
REGION: ALL

#### 12.10 MURCHISON (MADAKANE) TO PORT SHEPSTONE

FROM MURCHISON TAXI RANK TURN RIGHT INTO MAIN HARDING ROAD THEN LEFT INTO D1098 INTO MADAKANE AREA PICK AND DROP ALONG THE WAY AND RETURN BACK INTO HARDING MAIN ROAD TURN RIGHT PROCEED INTO MARBURG PICK AND DROP. TURN LEFT INTO NELSON MANDELA DRIVE PICK AND DROP ALONG THE WAY TURN RIGHT INTO RYDER STREET ANOTHER RIGHT INTO DENNIS SHEPSTONE ROAD LEFT INTO CORNER STREET PROCEED AND TURN RIGHT INTO BAZLEY CROSS R102 AND TURN LEFT INTO SINCLAIR ROAD PICK AND DROP INTO ORIBI PLAZA THEN PROCEED INTO AIKEN STREET TURN LEFT ON NELSON MANDELA DRIVE THEN RIGHT IN RYDER STREET PROCEED INTO PORT SHEPSTONE TAXI RANK AND RETURN BACK USING THE SAME ROUTES AS DESCRIBED.



LGKZNG13-2017-JUL REGION: ALL

1) Application Number: APP0081709

3) Applicant: BJ HLUBI ID NO. 4706245583081

**Association:** ZAMUKUKHANYA TAXI OWNERS

**ASSOCIATION** 

2) Gazette Number: LGKZNG13-2017-JUL

4) Applicant Address: P O BOX 2069 PORT SHEPSTONE KWAZULU NATAL

4240

5) Existing Licence Holder: NOT APPLICABLE

**ID NO.** NOT APPLICABLE

6) Existing Licence Holder Address: NOT APPLICABLE

7) Type of application: ADD AUTHORISATIONS/ROUTES

8) Operating Licence Number: LGKZN1003000216

9) Vehicle Type: MINIBUS

**10)** 1 X 15 (SEATED) + 0 (STANDING)

11) Region: UGU-OGWINI

12.1 MURCHISON (JESUS) TO PORT SHEPSTONE

FROM MURCHISON TAXI RANK TURN LEFT INTO MAIN HARDING ROAD AND TURN LEFT INTO KWANGWABE PROCEEDING INTO JESUS LOCATION PICK AND DROP INTO SASTI ROAD AND TURN LEFT INTO DAIRY ROAD CROSS P464 INTO PROTEA ROAD THEN TURN LEFT INTO NELSON MANDELA DRIVE PICK AND DROP ALONG THE WAY TURN RIGHT INTO RYDER STREET ANOTHER RIGHT INTO DENNIS SHEPSTONE ROAD AND LEFT INTO CORNER STREET PROCEED AND TURN RIGHT INTO BAZLEY CROSS R102 AND TURN LEFT INTO SINCLAIR ROAD PICK AND DROP INTO ORIBI PLAZA THEN PROCEED INTO AIKEN STREET TURN LEFT ON NELSON MANDELA DRIVE THEN RIGHT INTO RYDER STREET PROCEED INTO PORT SHEPSTONE TAXI RANK AND RETURN BACK USING THE SAME ROUTES AS DESCRIBED.

12.2 MURCHISON TO (MBOTSHA) TO PORT SHEPSTONE (ALTERNATIVE)

FROM MURCHISON TAXI RANK TURN LEFT INTO MAIN HARDING ROAD AND TURN RIGHT INTO D1014 PICK AND DROP PROCEED INTO MBOTSHA PASSING MGANKA AND TURN BACK INTO MAIN HARDING ROAD PROCEED INTO MARBURG TURN LEFT INTO NELSON MANDELA DRIVE AND PICK AND DROP ALONG THE WAY TURN RIGHT INTO RYDER STREET ANOTHER RIGHT INTO DENNIS SHEPSTONE ROAD AND LEFT INTO CORNER STREET PROCEED AND TURN RIGHT INTO BAZLEY CROSS R102 AND TURN LEFT INTO SINCLAIR ROAD PICK AND DROP INTO ORIBI PLAZA THEN PROCEED INTO AIKEN STREET TURN LEFT ON NELSON MANDELA DRIVE THEN RIGHT INTO RYDER STREET PROCEED INTO PORT SHEPSTONE TAXI RANK AND RETURN BACK USING THE SAME ROUTES AS DESCRIBED.

12.3 MURCHISON TO IZINGOLWENI.

MURCHISON TAXI RANK TURN RIGHT INTO MAIN HARDING ROAD AND PROCEED ALONG MAIN HARDING ROAD DROP ALONG THE WAY TURN LEFT INTO IZINGOLWENI AND RIGHT P284 IZINGOLWENI TAXI RANK. RETURN BACK WITH NO PASSENGER USING THE SAME ROUTES AS DESCRIBED.

12.4 MURCHISON TO PORT SHEPSTONE

FROM MURCHISON TAXI RANK TURN LEFT INTO MAIN HARDING ROAD PICK AND DROP MAVESHE, CROSS ROADS, NKONKA, KWASTHOLE, KING, MASHEMBENI, GANYAZA, NDUNENI, NOBAMBA, JOJI, ABC, NGWABE, NYENYEZI, MERLEWOOD, MARBURG PROCEED ALONG TURN LEFT INTO NELSON MANDELA DRIVE PICK AND DROP ALONG THE WAY TURN RIGHT INTO RYDER STREET ANOTHER RIGHT INTO DENNIS SHEPSTONE ROAD AND LEFT INTO CORNER STREET PROCEED AND TURN RIGHT INTO BAZLEY CROSS R102 AND TURN LEFT INTO SINCLAIR ROAD PICK AND DROP INTO ORIBI PLAZA THEN PROCEED INTO AIKEN STREET TURN LEFT ON NELSON MANDELA DRIVE THEN RIGHT INTO RYDER STREET PORT SHEPSTONE TAXI RANK AND RETURN BACK USING THE SAME ROUTES AS DESCRIBED WITH PASSENGERS.



GAZETTE LGKZNG13-2017-JUL REGION: ALL

#### 12.5 MURCHISON (ILLOVO MILLS) TO PORT SHEPSTONE

FROM MURCHISON TAXI RANK LEFT INTO MAIN HARDING ROAD PROCEED INTO MARBURG PICK AND DROP TURN LEFT INTO LEFT INTO P464 PROCEED INTO ILLOVO MILLS AND TURN LEFT INTO PELICAN ROAD AND TURN RIGHT INTO ALBERSVILLE ROAD AND LEFT INTO MEMORIAL ROAD PROCEED INTO REYNOLDS STREET AND TURN RIGHT INTO NELSON MANDELA DRIVE PICK AND DROP ALONG THE WAY TURN RIGHT INTO RYDER STREET ANOTHER RIGHT INTO DENNIS SHEPSTONE ROAD AND LEFT INTO CORNER STREET PROCEED AND TURN RIGHT INTO BAZLEY CROSS R102 AND TURN LEFT INTO SINCLAIR ROAD PICK AND DROP INTO ORIBI PLAZA THEN PROCEED INTO AIKEN STREET TURN LEFT INTO -NELSON MANDELA DRIVE THEN RIGHT INTO RYDER STREET PROCEED INTO PORT SHEPSTONE TAXI RANK AND RETURN BACK USING THE SAME ROUTES AS DESCRIBED.

### **12.6** MURCHISON (MKHOLOMBE) TO PORT SHEPSTONE

FROM MURCHISON TAXI RANK TURN LEFT INTO MAIN HARDING ROAD AND TURN LEFT INTO MKHOLOMBE RETURN BACK INTO CROSS MAIN HARDING ROAD INTO PALM ROAD (MERLEWOOD) AND TURN RIGHT (UNKNOWN ROAD) BACK INTO MAIN HARDING ROAD PROCEED TO PASS MARBURG AND TURN LEFT INTO NELSON MANDELA DRIVE PICK AND DROP ALONG THE WAY TURN RIGHT INTO RYDER STREET ANOTHER RIGHT INTO DENNIS SHEPSTONE ROAD AND LEFT INTO CORNER STREET PROCEED AND TURN RIGHT INTO BAZLEY CROSS R102 AND TURN LEFT INTO SINCLAIR ROAD PICK AND DROP INTO ORIBI PLAZA THEN PROCEED INTO AIKEN STREET TURN LEFT ON NELSON MANDELA DRIVE THEN RIGHT INTO RYDER STREET PROCEED INTO PORT SHEPSTONE TAXI RANK AND RETURN BACK USING THE SAME ROUTES AS DESCRIBED.

#### 12.7 MURCHISON TO MARGATE

FROM MURCHISON TAXI RANK TURN LEFT INTO MAIN HARDING ROAD PROCEED AND TURN RIGHT INTO R620 (MARINE DRIVE) PICK AND DROP, UGU MUNICIPALITY, CRESTON COLLEGE, MCDONALD FARM, THE TYDES, TYNERS TURN RIGHT INTO P55 AND PROCEED INTO SOUTH COAST MALL AND TURN BACK INTO P55 TURN RIGHT INTO R102 MARINE DRIVE PROCEED INTO SHELLY BEACH PICK AND DROP ST MICHAEL, UVONGO, SEA SLOPES, MANABA, TURN LEFT NKONGWENI TURN RIGHT INTO MARGATE POLICE STATION AND TURN LEFT INTOMARGATE TAXI RANK AND RETURN BACK USING THE SAME ROUTES AS DESCRIBED WITH PASSENGERS.

# 12.8 MURCHISON (REHOBOTH) TO PORT SHEPSTONE

FROM MURCHISON TAXI RANK TURN RIGHT INTO MAIN HARDING ROAD AND TURN RIGHT INTO D412 ESPERANZER DRIVE PICK AND DROP TO REHOBOTH AND RETURN BACK INTO MAIN HARDING ROAD PROCEED TO MARBURG AND TURN LEFT INTO NELSON MANDELA DRIVE PICK AND DROP ALONG THE WAY TURN RIGHT INTO RYDER STREET ANOTHER RIGHT INTO DENNIS SHEPSTONE ROAD AND LEFT INTO CORNER STREET PROCEED AND TURN PROCEED TO PASS MARBURG AND TURN LEFT INTO NELSON MANDELA DRIVE PICK AND DROP ALONG THE WAY TURN RIGHT INTO RYDER STREET ANOTHER RIGHT INTO DENNIS SHEPSTONE ROAD AND LEFT INTO CORNER STREET PROCEED AND TURN RIGHT INTO BAZLEY CROSS R102 AND TURN LEFT INTO SINCLAIR ROAD PICK AND DROP INTO ORIBI PLAZA THEN PROCEED INTO AIKEN STREET TURN LEFT ON NELSON MANDELA DRIVE THEN RIGHT INTO RYDER STREET PROCEED INTO PORT SHEPSTONE TAXI RANK AND RETURN BACK USING THE SAME ROUTES AS DESCRIBED.

## 12.9 MURCHISON (ORIBI FLATS) TO PORT SHEPSTONE

FROM MURCHISON TAXI RANK TURN LEFT INTO MAIN HARDING ROAD AND TURN LEFT INTO P262 ORIBI FLATS PICK AND DROP PROCEED TO IDWALA MILLS AND RETURN AND TURN LEFT INTO MAIN HARDING ROAD PROCEED TO MARBURG TURN LEFT TO NELSON MANDELA DRIVE



GAZETTE LGKZNG13-2017-JUL REGION: ALL

## 12.10 MURCHISON (MADAKANE) TO PORT SHEPSTONE

FROM MURCHISON TAXI RANK TURN RIGHT INTO MAIN HARDING ROAD THEN LEFT INTO D1098 INTO MADAKANE AREA PICK AND DROP ALONG THE WAY AND RETURN BACK INTO HARDING MAIN ROAD TURN RIGHT PROCEED INTO MARBURG PICK AND DROP. TURN LEFT INTO NELSON MANDELA DRIVE PICK AND DROP ALONG THE WAY TURN RIGHT INTO RYDER STREET ANOTHER RIGHT INTO DENNIS SHEPSTONE ROAD LEFT INTO CORNER STREET PROCEED AND TURN RIGHT INTO BAZLEY CROSS R102 AND TURN LEFT INTO SINCLAIR ROAD PICK AND DROP INTO ORIBI PLAZA THEN PROCEED INTO AIKEN STREET TURN LEFT ON NELSON MANDELA DRIVE THEN RIGHT IN RYDER STREET PROCEED INTO PORT SHEPSTONE TAXI RANK AND RETURN BACK USING THE SAME ROUTES AS DESCRIBED.



LGKZNG13-2017-JUL REGION: ALL

1) Application Number: APP0081710

 Applicant: BJ HLUBI ID NO. 4706245583081

Association: ZAMUKUKHANYA TAXI OWNERS

**ASSOCIATION** 

2) Gazette Number: LGKZNG13-2017-JUL

4) Applicant Address: P O BOX 2069 PORT SHEPSTONE KWAZULU NATAL

4240

5) Existing Licence Holder: NOT APPLICABLE

**ID NO.** NOT APPLICABLE

6) Existing Licence Holder Address:

NOT APPLICABLE

7) Type of application: ADD AUTHORISATIONS/ROUTES

9) Vehicle Type: MINIBUS

8) Operating Licence Number: LGKZN1003000217

**10)** 1 X 15 (SEATED) + 0 (STANDING)

11) Region: UGU-OGWINI

12.1 MURCHISON (JESUS) TO PORT SHEPSTONE

FROM MURCHISON TAXI RANK TURN LEFT INTO MAIN HARDING ROAD AND TURN LEFT INTO KWANGWABE PROCEEDING INTO JESUS LOCATION PICK AND DROP INTO SASTI ROAD AND TURN LEFT INTO DAIRY ROAD CROSS P464 INTO PROTEA ROAD THEN TURN LEFT INTO NELSON MANDELA DRIVE PICK AND DROP ALONG THE WAY TURN RIGHT INTO RYDER STREET ANOTHER RIGHT INTO DENNIS SHEPSTONE ROAD AND LEFT INTO CORNER STREET PROCEED AND TURN RIGHT INTO BAZLEY CROSS R102 AND TURN LEFT INTO SINCLAIR ROAD PICK AND DROP INTO ORIBI PLAZA THEN PROCEED INTO AIKEN STREET TURN LEFT ON NELSON MANDELA DRIVE THEN RIGHT INTO RYDER STREET PROCEED INTO PORT SHEPSTONE TAXI RANK AND RETURN BACK USING THE SAME ROUTES AS DESCRIBED.

**12.2** MURCHISON TO (MBOTSHA) TO PORT SHEPSTONE (ALTERNATIVE)

FROM MURCHISON TAXI RANK TURN LEFT INTO MAIN HARDING ROAD AND TURN RIGHT INTO D1014 PICK AND DROP PROCEED INTO MBOTSHA PASSING MGANKA AND TURN BACK INTO MAIN HARDING ROAD PROCEED INTO MARBURG TURN LEFT INTO NELSON MANDELA DRIVE AND PICK AND DROP ALONG THE WAY TURN RIGHT INTO RYDER STREET ANOTHER RIGHT INTO DENNIS SHEPSTONE ROAD AND LEFT INTO CORNER STREET PROCEED AND TURN RIGHT INTO BAZLEY CROSS R102 AND TURN LEFT INTO SINCLAIR ROAD PICK AND DROP INTO ORIBI PLAZA THEN PROCEED INTO AIKEN STREET TURN LEFT ON NELSON MANDELA DRIVE THEN RIGHT INTO RYDER STREET PROCEED INTO PORT SHEPSTONE TAXI RANK AND RETURN BACK USING THE SAME ROUTES AS DESCRIBED.

12.3 MURCHISON TO IZINGOLWENI.

MURCHISON TAXI RANK TURN RIGHT INTO MAIN HARDING ROAD AND PROCEED ALONG MAIN HARDING ROAD DROP ALONG THE WAY TURN LEFT INTO IZINGOLWENI AND RIGHT P284 IZINGOLWENI TAXI RANK. RETURN BACK WITH NO PASSENGER USING THE SAME ROUTES AS DESCRIBED.

12.4 MURCHISON TO PORT SHEPSTONE

FROM MURCHISON TAXI RANK TURN LEFT INTO MAIN HARDING ROAD PICK AND DROP MAVESHE, CROSS ROADS, NKONKA, KWASTHOLE, KING, MASHEMBENI, GANYAZA, NDUNENI, NOBAMBA, JOJI, ABC, NGWABE, NYENYEZI, MERLEWOOD, MARBURG PROCEED ALONG TURN LEFT INTO NELSON MANDELA DRIVE PICK AND DROP ALONG THE WAY TURN RIGHT INTO RYDER STREET ANOTHER RIGHT INTO DENNIS SHEPSTONE ROAD AND LEFT INTO CORNER STREET PROCEED AND TURN RIGHT INTO BAZLEY CROSS R102 AND TURN LEFT INTO SINCLAIR ROAD PICK AND DROP INTO ORIBI PLAZA THEN PROCEED INTO AIKEN STREET TURN LEFT ON NELSON MANDELA DRIVE THEN RIGHT INTO RYDER STREET PORT SHEPSTONE TAXI RANK AND RETURN BACK USING THE SAME ROUTES AS DESCRIBED WITH PASSENGERS.



GAZETTE LGKZNG13-2017-JUL

**REGION: ALL** 

#### 12.5 MURCHISON (ILLOVO MILLS) TO PORT SHEPSTONE

FROM MURCHISON TAXI RANK LEFT INTO MAIN HARDING ROAD PROCEED INTO MARBURG PICK AND DROP TURN LEFT INTO LEFT INTO P464 PROCEED INTO ILLOVO MILLS AND TURN LEFT INTO PELICAN ROAD AND TURN RIGHT INTO ALBERSVILLE ROAD AND LEFT INTO MEMORIAL ROAD PROCEED INTO REYNOLDS STREET AND TURN RIGHT INTO NELSON MANDELA DRIVE PICK AND DROP ALONG THE WAY TURN RIGHT INTO RYDER STREET ANOTHER RIGHT INTO DENNIS SHEPSTONE ROAD AND LEFT INTO CORNER STREET PROCEED AND TURN RIGHT INTO BAZLEY CROSS R102 AND TURN LEFT INTO SINCLAIR ROAD PICK AND DROP INTO ORIBI PLAZA THEN PROCEED INTO AIKEN STREET TURN LEFT INTO -NELSON MANDELA DRIVE THEN RIGHT INTO RYDER STREET PROCEED INTO PORT SHEPSTONE TAXI RANK AND RETURN BACK USING THE SAME ROUTES AS DESCRIBED.

### 12.6 MURCHISON (MKHOLOMBE) TO PORT SHEPSTONE

FROM MURCHISON TAXI RANK TURN LEFT INTO MAIN HARDING ROAD AND TURN LEFT INTO MKHOLOMBE RETURN BACK INTO CROSS MAIN HARDING ROAD INTO PALM ROAD (MERLEWOOD) AND TURN RIGHT (UNKNOWN ROAD) BACK INTO MAIN HARDING ROAD PROCEED TO PASS MARBURG AND TURN LEFT INTO NELSON MANDELA DRIVE PICK AND DROP ALONG THE WAY TURN RIGHT INTO RYDER STREET ANOTHER RIGHT INTO DENNIS SHEPSTONE ROAD AND LEFT INTO CORNER STREET PROCEED AND TURN RIGHT INTO BAZLEY CROSS R102 AND TURN LEFT INTO SINCLAIR ROAD PICK AND DROP INTO ORIBI PLAZA THEN PROCEED INTO AIKEN STREET TURN LEFT ON NELSON MANDELA DRIVE THEN RIGHT INTO RYDER STREET PROCEED INTO PORT SHEPSTONE TAXI RANK AND RETURN BACK USING THE SAME ROUTES AS DESCRIBED.

#### 12.7 MURCHISON TO MARGATE

FROM MURCHISON TAXI RANK TURN LEFT INTO MAIN HARDING ROAD PROCEED AND TURN RIGHT INTO R620 (MARINE DRIVE) PICK AND DROP, UGU MUNICIPALITY, CRESTON COLLEGE, MCDONALD FARM, THE TYDES, TYNERS TURN RIGHT INTO P55 AND PROCEED INTO SOUTH COAST MALL AND TURN BACK INTO P55 TURN RIGHT INTO R102 MARINE DRIVE PROCEED INTO SHELLY BEACH PICK AND DROP ST MICHAEL, UVONGO, SEA SLOPES, MANABA, TURN LEFT NKONGWENI TURN RIGHT INTO MARGATE POLICE STATION AND TURN LEFT INTOMARGATE TAXI RANK AND RETURN BACK USING THE SAME ROUTES AS DESCRIBED WITH PASSENGERS.

# 12.8 MURCHISON (REHOBOTH) TO PORT SHEPSTONE

FROM MURCHISON TAXI RANK TURN RIGHT INTO MAIN HARDING ROAD AND TURN RIGHT INTO D412 ESPERANZER DRIVE PICK AND DROP TO REHOBOTH AND RETURN BACK INTO MAIN HARDING ROAD PROCEED TO MARBURG AND TURN LEFT INTO NELSON MANDELA DRIVE PICK AND DROP ALONG THE WAY TURN RIGHT INTO RYDER STREET ANOTHER RIGHT INTO DENNIS SHEPSTONE ROAD AND LEFT INTO CORNER STREET PROCEED AND TURN PROCEED TO PASS MARBURG AND TURN LEFT INTO NELSON MANDELA DRIVE PICK AND DROP ALONG THE WAY TURN RIGHT INTO RYDER STREET ANOTHER RIGHT INTO DENNIS SHEPSTONE ROAD AND LEFT INTO CORNER STREET PROCEED AND TURN RIGHT INTO BAZLEY CROSS R102 AND TURN LEFT INTO SINCLAIR ROAD PICK AND DROP INTO ORIBI PLAZA THEN PROCEED INTO AIKEN STREET TURN LEFT ON NELSON MANDELA DRIVE THEN RIGHT INTO RYDER STREET PROCEED INTO PORT SHEPSTONE TAXI RANK AND RETURN BACK USING THE SAME ROUTES AS DESCRIBED.

#### 12.9 MURCHISON (ORIBI FLATS) TO PORT SHEPSTONE

FROM MURCHISON TAXI RANK TURN LEFT INTO MAIN HARDING ROAD AND TURN LEFT INTO P262 ORIBI FLATS PICK AND DROP PROCEED TO IDWALA MILLS AND RETURN AND TURN LEFT INTO MAIN HARDING ROAD PROCEED TO MARBURG TURN LEFT TO NELSON MANDELA DRIVE



GAZETTE LGKZNG13-2017-JUL REGION: ALL

#### 12.10 MURCHISON (MADAKANE) TO PORT SHEPSTONE

FROM MURCHISON TAXI RANK TURN RIGHT INTO MAIN HARDING ROAD THEN LEFT INTO D1098 INTO MADAKANE AREA PICK AND DROP ALONG THE WAY AND RETURN BACK INTO HARDING MAIN ROAD TURN RIGHT PROCEED INTO MARBURG PICK AND DROP. TURN LEFT INTO NELSON MANDELA DRIVE PICK AND DROP ALONG THE WAY TURN RIGHT INTO RYDER STREET ANOTHER RIGHT INTO DENNIS SHEPSTONE ROAD LEFT INTO CORNER STREET PROCEED AND TURN RIGHT INTO BAZLEY CROSS R102 AND TURN LEFT INTO SINCLAIR ROAD PICK AND DROP INTO ORIBI PLAZA THEN PROCEED INTO AIKEN STREET TURN LEFT ON NELSON MANDELA DRIVE THEN RIGHT IN RYDER STREET PROCEED INTO PORT SHEPSTONE TAXI RANK AND RETURN BACK USING THE SAME ROUTES AS DESCRIBED.



GAZETTE LGKZNG13-2017-JUL

**REGION: ALL** 

1) Application Number: APP0081713

3) Applicant: HM NDWALANE ID NO. 5602045684089

**Association:** ZAMUKUKHANYA TAXI OWNERS

**ASSOCIATION** 

2) Gazette Number: LGKZNG13-2017-JUL

4) Applicant Address: P.O BOX 74608 PORT SHEPSTONE KWAZULU NATAL

4240

5) Existing Licence Holder: NOT APPLICABLE

**ID NO. NOT APPLICABLE** 

6) Existing Licence Holder Address: NOT APPLICABLE

7) Type of application: ADD AUTHORISATIONS/ROUTES

8) Operating Licence Number: LKNKZN0150294

1 X 15 (SEATED) + 0 (STANDING)

9) Vehicle Type: NOT AVAILABLE

11) Region: UGU-OGWINI

12.1 MURCHISON (JESUS) TO PORT SHEPSTONE

FROM MURCHISON TAXI RANK TURN LEFT INTO MAIN HARDING ROAD AND TURN LEFT INTO KWANGWABE PROCEEDING INTO JESUS LOCATION PICK AND DROP INTO SASTI ROAD AND TURN LEFT INTO DAIRY ROAD CROSS P464 INTO PROTEA ROAD THEN TURN LEFT INTO NELSON MANDELA DRIVE PICK AND DROP ALONG THE WAY TURN RIGHT INTO RYDER STREET ANOTHER RIGHT INTO DENNIS SHEPSTONE ROAD AND LEFT INTO CORNER STREET PROCEED AND TURN RIGHT INTO BAZLEY CROSS R102 AND TURN LEFT INTO SINCLAIR ROAD PICK AND DROP INTO ORIBI PLAZA THEN PROCEED INTO AIKEN STREET TURN LEFT ON NELSON MANDELA DRIVE THEN RIGHT INTO RYDER STREET PROCEED INTO PORT SHEPSTONE TAXI RANK AND RETURN BACK USING THE SAME ROUTES AS DESCRIBED.

**12.2** MURCHISON TO (MBOTSHA) TO PORT SHEPSTONE (ALTERNATIVE)

FROM MURCHISON TAXI RANK TURN LEFT INTO MAIN HARDING ROAD AND TURN RIGHT INTO D1014 PICK AND DROP PROCEED INTO MBOTSHA PASSING MGANKA AND TURN BACK INTO MAIN HARDING ROAD PROCEED INTO MARBURG TURN LEFT INTO NELSON MANDELA DRIVE AND PICK AND DROP ALONG THE WAY TURN RIGHT INTO RYDER STREET ANOTHER RIGHT INTO DENNIS SHEPSTONE ROAD AND LEFT INTO CORNER STREET PROCEED AND TURN RIGHT INTO BAZLEY CROSS R102 AND TURN LEFT INTO SINCLAIR ROAD PICK AND DROP INTO ORIBI PLAZA THEN PROCEED INTO AIKEN STREET TURN LEFT ON NELSON MANDELA DRIVE THEN RIGHT INTO RYDER STREET PROCEED INTO PORT SHEPSTONE TAXI RANK AND RETURN BACK USING THE SAME ROUTES AS DESCRIBED.

12.3 MURCHISON TO IZINGOLWENI.

MURCHISON TAXI RANK TURN RIGHT INTO MAIN HARDING ROAD AND PROCEED ALONG MAIN HARDING ROAD DROP ALONG THE WAY TURN LEFT INTO IZINGOLWENI AND RIGHT P284 IZINGOLWENI TAXI RANK. RETURN BACK WITH NO PASSENGER USING THE SAME ROUTES AS DESCRIBED.

12.4 MURCHISON TO PORT SHEPSTONE

FROM MURCHISON TAXI RANK TURN LEFT INTO MAIN HARDING ROAD PICK AND DROP MAVESHE, CROSS ROADS, NKONKA, KWASTHOLE, KING, MASHEMBENI, GANYAZA, NDUNENI, NOBAMBA, JOJI, ABC, NGWABE, NYENYEZI, MERLEWOOD, MARBURG PROCEED ALONG TURN LEFT INTO NELSON MANDELA DRIVE PICK AND DROP ALONG THE WAY TURN RIGHT INTO RYDER STREET ANOTHER RIGHT INTO DENNIS SHEPSTONE ROAD AND LEFT INTO CORNER STREET PROCEED AND TURN RIGHT INTO BAZLEY CROSS R102 AND TURN LEFT INTO SINCLAIR ROAD PICK AND DROP INTO ORIBI PLAZA THEN PROCEED INTO AIKEN STREET TURN LEFT ON NELSON MANDELA DRIVE THEN RIGHT INTO RYDER STREET PORT SHEPSTONE TAXI RANK AND RETURN BACK USING THE SAME ROUTES AS DESCRIBED

WITH PASSENGERS.



GAZETTE LGKZNG13-2017-JUL REGION: ALL

#### 12.5 MURCHISON (ILLOVO MILLS) TO PORT SHEPSTONE

FROM MURCHISON TAXI RANK LEFT INTO MAIN HARDING ROAD PROCEED INTO MARBURG PICK AND DROP TURN LEFT INTO LEFT INTO P464 PROCEED INTO ILLOVO MILLS AND TURN LEFT INTO PELICAN ROAD AND TURN RIGHT INTO ALBERSVILLE ROAD AND LEFT INTO MEMORIAL ROAD PROCEED INTO REYNOLDS STREET AND TURN RIGHT INTO NELSON MANDELA DRIVE PICK AND DROP ALONG THE WAY TURN RIGHT INTO RYDER STREET ANOTHER RIGHT INTO DENNIS SHEPSTONE ROAD AND LEFT INTO CORNER STREET PROCEED AND TURN RIGHT INTO BAZLEY CROSS R102 AND TURN LEFT INTO SINCLAIR ROAD PICK AND DROP INTO ORIBI PLAZA THEN PROCEED INTO AIKEN STREET TURN LEFT INTO -NELSON MANDELA DRIVE THEN RIGHT INTO RYDER STREET PROCEED INTO PORT SHEPSTONE TAXI RANK AND RETURN BACK USING THE SAME ROUTES AS DESCRIBED.

### **12.6** MURCHISON (MKHOLOMBE) TO PORT SHEPSTONE

FROM MURCHISON TAXI RANK TURN LEFT INTO MAIN HARDING ROAD AND TURN LEFT INTO MKHOLOMBE RETURN BACK INTO CROSS MAIN HARDING ROAD INTO PALM ROAD (MERLEWOOD) AND TURN RIGHT (UNKNOWN ROAD) BACK INTO MAIN HARDING ROAD PROCEED TO PASS MARBURG AND TURN LEFT INTO NELSON MANDELA DRIVE PICK AND DROP ALONG THE WAY TURN RIGHT INTO RYDER STREET ANOTHER RIGHT INTO DENNIS SHEPSTONE ROAD AND LEFT INTO CORNER STREET PROCEED AND TURN RIGHT INTO BAZLEY CROSS R102 AND TURN LEFT INTO SINCLAIR ROAD PICK AND DROP INTO ORIBI PLAZA THEN PROCEED INTO AIKEN STREET TURN LEFT ON NELSON MANDELA DRIVE THEN RIGHT INTO RYDER STREET PROCEED INTO PORT SHEPSTONE TAXI RANK AND RETURN BACK USING THE SAME ROUTES AS DESCRIBED.

#### 12.7 MURCHISON TO MARGATE

FROM MURCHISON TAXI RANK TURN LEFT INTO MAIN HARDING ROAD PROCEED AND TURN RIGHT INTO R620 (MARINE DRIVE) PICK AND DROP, UGU MUNICIPALITY, CRESTON COLLEGE, MCDONALD FARM, THE TYDES, TYNERS TURN RIGHT INTO P55 AND PROCEED INTO SOUTH COAST MALL AND TURN BACK INTO P55 TURN RIGHT INTO R102 MARINE DRIVE PROCEED INTO SHELLY BEACH PICK AND DROP ST MICHAEL, UVONGO, SEA SLOPES, MANABA, TURN LEFT NKONGWENI TURN RIGHT INTO MARGATE POLICE STATION AND TURN LEFT INTOMARGATE TAXI RANK AND RETURN BACK USING THE SAME ROUTES AS DESCRIBED WITH PASSENGERS.

# 12.8 MURCHISON (REHOBOTH) TO PORT SHEPSTONE

FROM MURCHISON TAXI RANK TURN RIGHT INTO MAIN HARDING ROAD AND TURN RIGHT INTO D412 ESPERANZER DRIVE PICK AND DROP TO REHOBOTH AND RETURN BACK INTO MAIN HARDING ROAD PROCEED TO MARBURG AND TURN LEFT INTO NELSON MANDELA DRIVE PICK AND DROP ALONG THE WAY TURN RIGHT INTO RYDER STREET ANOTHER RIGHT INTO DENNIS SHEPSTONE ROAD AND LEFT INTO CORNER STREET PROCEED AND TURN PROCEED TO PASS MARBURG AND TURN LEFT INTO NELSON MANDELA DRIVE PICK AND DROP ALONG THE WAY TURN RIGHT INTO RYDER STREET ANOTHER RIGHT INTO DENNIS SHEPSTONE ROAD AND LEFT INTO CORNER STREET PROCEED AND TURN RIGHT INTO BAZLEY CROSS R102 AND TURN LEFT INTO SINCLAIR ROAD PICK AND DROP INTO ORIBI PLAZA THEN PROCEED INTO AIKEN STREET TURN LEFT ON NELSON MANDELA DRIVE THEN RIGHT INTO RYDER STREET PROCEED INTO PORT SHEPSTONE TAXI RANK AND RETURN BACK USING THE SAME ROUTES AS DESCRIBED.

#### 12.9 MURCHISON (ORIBI FLATS) TO PORT SHEPSTONE

FROM MURCHISON TAXI RANK TURN LEFT INTO MAIN HARDING ROAD AND TURN LEFT INTO P262 ORIBI FLATS PICK AND DROP PROCEED TO IDWALA MILLS AND RETURN AND TURN LEFT INTO MAIN HARDING ROAD PROCEED TO MARBURG TURN LEFT TO NELSON MANDELA DRIVE



GAZETTE LGKZNG13-2017-JUL

**REGION: ALL** 

12.10 | MURCHISON (MADAKANE) TO PORT SHEPSTONE

FROM MURCHISON TAXI RANK TURN RIGHT INTO MAIN HARDING ROAD THEN LEFT INTO D1098 INTO MADAKANE AREA PICK AND DROP ALONG THE WAY AND RETURN BACK INTO HARDING MAIN ROAD TURN RIGHT PROCEED INTO MARBURG PICK AND DROP. TURN LEFT INTO NELSON MANDELA DRIVE PICK AND DROP ALONG THE WAY TURN RIGHT INTO RYDER STREET ANOTHER RIGHT INTO DENNIS SHEPSTONE ROAD LEFT INTO CORNER STREET PROCEED AND TURN RIGHT INTO BAZLEY CROSS R102 AND TURN LEFT INTO SINCLAIR ROAD PICK AND DROP INTO ORIBI PLAZA THEN PROCEED INTO AIKEN STREET TURN LEFT ON NELSON MANDELA DRIVE THEN RIGHT IN RYDER STREET PROCEED INTO PORT SHEPSTONE TAXI RANK AND RETURN BACK USING THE SAME ROUTES AS DESCRIBED.



LGKZNG13-2017-JUL REGION: ALL

1) Application Number: APP0082014

Applicant: BA MKHUNGO
 ID NO. 4008075421080

**Association:** ZAMUKUKHANYA TAXI OWNERS

**ASSOCIATION** 

2) Gazette Number: LGKZNG13-2017-JUL

4) Applicant Address: PO BOX 1549 PORT SHEPSTONE KWAZULU-NATAL

4240

5) Existing Licence Holder: NOT APPLICABLE

**ID NO. NOT APPLICABLE** 

6) Existing Licence Holder Address: NOT APPLICABLE

7) Type of application: ADD AUTHORISATIONS/ROUTES

9) Vehicle Type: MINIBUS11) Region: UGU-OGWINI

8) Operating Licence Number: LGKZN1003000060

**10)** 1 X 15 (SEATED) + 0 (STANDING)

12.1 MURCHISON (JESUS) TO PORT SHEPSTONE

FROM MURCHISON TAXI RANK TURN LEFT INTO MAIN HARDING ROAD AND TURN LEFT INTO KWANGWABE PROCEEDING INTO JESUS LOCATION PICK AND DROP INTO SASTI ROAD AND TURN LEFT INTO DAIRY ROAD CROSS P464 INTO PROTEA ROAD THEN TURN LEFT INTO NELSON MANDELA DRIVE PICK AND DROP ALONG THE WAY TURN RIGHT INTO RYDER STREET ANOTHER RIGHT INTO DENNIS SHEPSTONE ROAD AND LEFT INTO CORNER STREET PROCEED AND TURN RIGHT INTO BAZLEY CROSS R102 AND TURN LEFT INTO SINCLAIR ROAD PICK AND DROP INTO ORIBI PLAZA THEN PROCEED INTO AIKEN STREET TURN LEFT ON NELSON MANDELA DRIVE THEN RIGHT INTO RYDER STREET PROCEED INTO PORT SHEPSTONE TAXI RANK AND RETURN BACK USING THE SAME ROUTES AS DESCRIBED.

**12.2** MURCHISON TO (MBOTSHA) TO PORT SHEPSTONE (ALTERNATIVE)

FROM MURCHISON TAXI RANK TURN LEFT INTO MAIN HARDING ROAD AND TURN RIGHT INTO D1014 PICK AND DROP PROCEED INTO MBOTSHA PASSING MGANKA AND TURN BACK INTO MAIN HARDING ROAD PROCEED INTO MARBURG TURN LEFT INTO NELSON MANDELA DRIVE AND PICK AND DROP ALONG THE WAY TURN RIGHT INTO RYDER STREET ANOTHER RIGHT INTO DENNIS SHEPSTONE ROAD AND LEFT INTO CORNER STREET PROCEED AND TURN RIGHT INTO BAZLEY CROSS R102 AND TURN LEFT INTO SINCLAIR ROAD PICK AND DROP INTO ORIBI PLAZA THEN PROCEED INTO AIKEN STREET TURN LEFT ON NELSON MANDELA DRIVE THEN RIGHT INTO RYDER STREET PROCEED INTO PORT SHEPSTONE TAXI RANK AND RETURN BACK USING THE SAME ROUTES AS DESCRIBED.

12.3 MURCHISON TO IZINGOLWENI.

MURCHISON TAXI RANK TURN RIGHT INTO MAIN HARDING ROAD AND PROCEED ALONG MAIN HARDING ROAD DROP ALONG THE WAY TURN LEFT INTO IZINGOLWENI AND RIGHT P284 IZINGOLWENI TAXI RANK. RETURN BACK WITH NO PASSENGER USING THE SAME ROUTES AS DESCRIBED.

12.4 MURCHISON TO PORT SHEPSTONE

FROM MURCHISON TAXI RANK TURN LEFT INTO MAIN HARDING ROAD PICK AND DROP MAVESHE, CROSS ROADS, NKONKA, KWASTHOLE, KING, MASHEMBENI, GANYAZA, NDUNENI, NOBAMBA, JOJI, ABC, NGWABE, NYENYEZI, MERLEWOOD, MARBURG PROCEED ALONG TURN LEFT INTO NELSON MANDELA DRIVE PICK AND DROP ALONG THE WAY TURN RIGHT INTO RYDER STREET ANOTHER RIGHT INTO DENNIS SHEPSTONE ROAD AND LEFT INTO CORNER STREET PROCEED AND TURN RIGHT INTO BAZLEY CROSS R102 AND TURN LEFT INTO SINCLAIR ROAD PICK AND DROP INTO ORIBI PLAZA THEN PROCEED INTO AIKEN STREET TURN LEFT ON NELSON MANDELA DRIVE THEN RIGHT INTO RYDER STREET PORT SHEPSTONE TAXI RANK AND RETURN BACK USING THE SAME ROUTES AS DESCRIBED WITH PASSENGERS.



GAZETTE LGKZNG13-2017-JUL

REGION: ALL

## 12.5 MURCHISON (ILLOVO MILLS) TO PORT SHEPSTONE

FROM MURCHISON TAXI RANK LEFT INTO MAIN HARDING ROAD PROCEED INTO MARBURG PICK AND DROP TURN LEFT INTO LEFT INTO P464 PROCEED INTO ILLOVO MILLS AND TURN LEFT INTO PELICAN ROAD AND TURN RIGHT INTO ALBERSVILLE ROAD AND LEFT INTO MEMORIAL ROAD PROCEED INTO REYNOLDS STREET AND TURN RIGHT INTO NELSON MANDELA DRIVE PICK AND DROP ALONG THE WAY TURN RIGHT INTO RYDER STREET ANOTHER RIGHT INTO DENNIS SHEPSTONE ROAD AND LEFT INTO CORNER STREET PROCEED AND TURN RIGHT INTO BAZLEY CROSS R102 AND TURN LEFT INTO SINCLAIR ROAD PICK AND DROP INTO ORIBI PLAZA THEN PROCEED INTO AIKEN STREET TURN LEFT INTO -NELSON MANDELA DRIVE THEN RIGHT INTO RYDER STREET PROCEED INTO PORT SHEPSTONE TAXI RANK AND RETURN BACK USING THE SAME ROUTES AS DESCRIBED.

### 12.6 MURCHISON (MKHOLOMBE) TO PORT SHEPSTONE

FROM MURCHISON TAXI RANK TURN LEFT INTO MAIN HARDING ROAD AND TURN LEFT INTO MKHOLOMBE RETURN BACK INTO CROSS MAIN HARDING ROAD INTO PALM ROAD (MERLEWOOD) AND TURN RIGHT (UNKNOWN ROAD) BACK INTO MAIN HARDING ROAD PROCEED TO PASS MARBURG AND TURN LEFT INTO NELSON MANDELA DRIVE PICK AND DROP ALONG THE WAY TURN RIGHT INTO RYDER STREET ANOTHER RIGHT INTO DENNIS SHEPSTONE ROAD AND LEFT INTO CORNER STREET PROCEED AND TURN RIGHT INTO BAZLEY CROSS R102 AND TURN LEFT INTO SINCLAIR ROAD PICK AND DROP INTO ORIBI PLAZA THEN PROCEED INTO AIKEN STREET TURN LEFT ON NELSON MANDELA DRIVE THEN RIGHT INTO RYDER STREET PROCEED INTO PORT SHEPSTONE TAXI RANK AND RETURN BACK USING THE SAME ROUTES AS DESCRIBED.

### 12.7 MURCHISON TO MARGATE

FROM MURCHISON TAXI RANK TURN LEFT INTO MAIN HARDING ROAD PROCEED AND TURN RIGHT INTO R620 (MARINE DRIVE) PICK AND DROP, UGU MUNICIPALITY, CRESTON COLLEGE, MCDONALD FARM, THE TYDES, TYNERS TURN RIGHT INTO P55 AND PROCEED INTO SOUTH COAST MALL AND TURN BACK INTO P55 TURN RIGHT INTO R102 MARINE DRIVE PROCEED INTO SHELLY BEACH PICK AND DROP ST MICHAEL, UVONGO, SEA SLOPES, MANABA, TURN LEFT NKONGWENI TURN RIGHT INTO MARGATE POLICE STATION AND TURN LEFT INTOMARGATE TAXI RANK AND RETURN BACK USING THE SAME ROUTES AS DESCRIBED WITH PASSENGERS.

# 12.8 MURCHISON (REHOBOTH) TO PORT SHEPSTONE

FROM MURCHISON TAXI RANK TURN RIGHT INTO MAIN HARDING ROAD AND TURN RIGHT INTO D412 ESPERANZER DRIVE PICK AND DROP TO REHOBOTH AND RETURN BACK INTO MAIN HARDING ROAD PROCEED TO MARBURG AND TURN LEFT INTO NELSON MANDELA DRIVE PICK AND DROP ALONG THE WAY TURN RIGHT INTO RYDER STREET ANOTHER RIGHT INTO DENNIS SHEPSTONE ROAD AND LEFT INTO CORNER STREET PROCEED AND TURN PROCEED TO PASS MARBURG AND TURN LEFT INTO NELSON MANDELA DRIVE PICK AND DROP ALONG THE WAY TURN RIGHT INTO RYDER STREET ANOTHER RIGHT INTO DENNIS SHEPSTONE ROAD AND LEFT INTO CORNER STREET PROCEED AND TURN RIGHT INTO BAZLEY CROSS R102 AND TURN LEFT INTO SINCLAIR ROAD PICK AND DROP INTO ORIBI PLAZA THEN PROCEED INTO AIKEN STREET TURN LEFT ON NELSON MANDELA DRIVE THEN RIGHT INTO RYDER STREET PROCEED INTO PORT SHEPSTONE TAXI RANK AND RETURN BACK USING THE SAME ROUTES AS DESCRIBED.

#### 12.9 MURCHISON (ORIBI FLATS) TO PORT SHEPSTONE

FROM MURCHISON TAXI RANK TURN LEFT INTO MAIN HARDING ROAD AND TURN LEFT INTO P262 ORIBI FLATS PICK AND DROP PROCEED TO IDWALA MILLS AND RETURN AND TURN LEFT INTO MAIN HARDING ROAD PROCEED TO MARBURG TURN LEFT TO NELSON MANDELA DRIVE



GAZETTE LGKZNG13-2017-JUL REGION: ALL

#### 12.10 MURCHISON (MADAKANE) TO PORT SHEPSTONE

FROM MURCHISON TAXI RANK TURN RIGHT INTO MAIN HARDING ROAD THEN LEFT INTO D1098 INTO MADAKANE AREA PICK AND DROP ALONG THE WAY AND RETURN BACK INTO HARDING MAIN ROAD TURN RIGHT PROCEED INTO MARBURG PICK AND DROP. TURN LEFT INTO NELSON MANDELA DRIVE PICK AND DROP ALONG THE WAY TURN RIGHT INTO RYDER STREET ANOTHER RIGHT INTO DENNIS SHEPSTONE ROAD LEFT INTO CORNER STREET PROCEED AND TURN RIGHT INTO BAZLEY CROSS R102 AND TURN LEFT INTO SINCLAIR ROAD PICK AND DROP INTO ORIBI PLAZA THEN PROCEED INTO AIKEN STREET TURN LEFT ON NELSON MANDELA DRIVE THEN RIGHT IN RYDER STREET PROCEED INTO PORT SHEPSTONE TAXI RANK AND RETURN BACK USING THE SAME ROUTES AS DESCRIBED.



LGKZNG13-2017-JUL **REGION: ALL** 

**Application Number: APP0082015** 

3) Applicant: BA MKHUNGO ID NO. 4008075421080

Association: ZAMUKUKHANYA TAXI OWNERS

**ASSOCIATION** 

Gazette Number: LGKZNG13-2017-JUL 2)

4) Applicant Address: PO BOX 1549 PORT SHEPSTONE KWAZULU-NATAL

5) **Existing Licence Holder: NOT APPLICABLE** 

**ID NO. NOT APPLICABLE** 

6) **Existing Licence Holder Address:** NOT APPLICABLE

Type of application: ADD AUTHORISATIONS/ROUTES 7)

**Operating Licence Number:** 8)

LGKZN1003000220

Vehicle Type: MINIBUS

10) 1 X 15 (SEATED) + 0 (STANDING)

11) Region: UGU-OGWINI

12.1 MURCHISON (JESUS) TO PORT SHEPSTONE

> FROM MURCHISON TAXI RANK TURN LEFT INTO MAIN HARDING ROAD AND TURN LEFT INTO KWANGWABE PROCEEDING INTO JESUS LOCATION PICK AND DROP INTO SASTI ROAD AND TURN LEFT INTO DAIRY ROAD CROSS P464 INTO PROTEA ROAD THEN TURN LEFT INTO NELSON MANDELA DRIVE PICK AND DROP ALONG THE WAY TURN RIGHT INTO RYDER STREET ANOTHER RIGHT INTO DENNIS SHEPSTONE ROAD AND LEFT INTO CORNER STREET PROCEED AND TURN RIGHT INTO BAZLEY CROSS R102 AND TURN LEFT INTO SINCLAIR ROAD PICK AND DROP INTO ORIBI PLAZA THEN PROCEED INTO AIKEN STREET TURN LEFT ON NELSON MANDELA DRIVE THEN RIGHT INTO RYDER STREET PROCEED INTO PORT SHEPSTONE TAXI RANK AND RETURN BACK USING THE SAME ROUTES AS DESCRIBED.

12.2 MURCHISON TO (MBOTSHA) TO PORT SHEPSTONE (ALTERNATIVE)

FROM MURCHISON TAXI RANK TURN LEFT INTO MAIN HARDING ROAD AND TURN RIGHT INTO D1014 PICK AND DROP PROCEED INTO MBOTSHA PASSING MGANKA AND TURN BACK INTO MAIN HARDING ROAD PROCEED INTO MARBURG TURN LEFT INTO NELSON MANDELA DRIVE AND PICK AND DROP ALONG THE WAY TURN RIGHT INTO RYDER STREET ANOTHER RIGHT INTO DENNIS SHEPSTONE ROAD AND LEFT INTO CORNER STREET PROCEED AND TURN RIGHT INTO BAZLEY CROSS R102 AND TURN LEFT INTO SINCLAIR ROAD PICK AND DROP INTO ORIBI PLAZA THEN PROCEED INTO AIKEN STREET TURN LEFT ON NELSON MANDELA DRIVE THEN RIGHT INTO RYDER STREET PROCEED INTO PORT SHEPSTONE TAXI RANK AND RETURN BACK USING THE SAME ROUTES AS DESCRIBED.

12.3 MURCHISON TO IZINGOLWENI.

MURCHISON TAXI RANK TURN RIGHT INTO MAIN HARDING ROAD AND PROCEED ALONG MAIN HARDING ROAD DROP ALONG THE WAY TURN LEFT INTO IZINGOLWENI AND RIGHT P284 IZINGOLWENI TAXI RANK. RETURN BACK WITH NO PASSENGER USING THE SAME ROUTES AS DESCRIBED.

12.4 MURCHISON TO PORT SHEPSTONE

> FROM MURCHISON TAXI RANK TURN LEFT INTO MAIN HARDING ROAD PICK AND DROP MAVESHE, CROSS ROADS, NKONKA, KWASTHOLE, KING, MASHEMBENI, GANYAZA, NDUNENI, NOBAMBA, JOJI, ABC, NGWABE, NYENYEZI, MERLEWOOD, MARBURG PROCEED ALONG TURN LEFT INTO NELSON MANDELA DRIVE PICK AND DROP ALONG THE WAY TURN RIGHT INTO RYDER STREET ANOTHER RIGHT INTO DENNIS SHEPSTONE ROAD AND LEFT INTO CORNER STREET PROCEED AND TURN RIGHT INTO BAZLEY CROSS R102 AND TURN LEFT INTO SINCLAIR ROAD PICK AND DROP INTO ORIBI PLAZA THEN PROCEED INTO AIKEN STREET TURN LEFT ON NELSON MANDELA DRIVE THEN RIGHT INTO RYDER STREET PORT SHEPSTONE TAXI RANK AND RETURN BACK USING THE SAME ROUTES AS **DESCRIBED** WITH PASSENGERS.



GAZETTE LGKZNG13-2017-JUL REGION: ALL

#### 12.5 MURCHISON (ILLOVO MILLS) TO PORT SHEPSTONE

FROM MURCHISON TAXI RANK LEFT INTO MAIN HARDING ROAD PROCEED INTO MARBURG PICK AND DROP TURN LEFT INTO LEFT INTO P464 PROCEED INTO ILLOVO MILLS AND TURN LEFT INTO PELICAN ROAD AND TURN RIGHT INTO ALBERSVILLE ROAD AND LEFT INTO MEMORIAL ROAD PROCEED INTO REYNOLDS STREET AND TURN RIGHT INTO NELSON MANDELA DRIVE PICK AND DROP ALONG THE WAY TURN RIGHT INTO RYDER STREET ANOTHER RIGHT INTO DENNIS SHEPSTONE ROAD AND LEFT INTO CORNER STREET PROCEED AND TURN RIGHT INTO BAZLEY CROSS R102 AND TURN LEFT INTO SINCLAIR ROAD PICK AND DROP INTO ORIBI PLAZA THEN PROCEED INTO AIKEN STREET TURN LEFT INTO -NELSON MANDELA DRIVE THEN RIGHT INTO RYDER STREET PROCEED INTO PORT SHEPSTONE TAXI RANK AND RETURN BACK USING THE SAME ROUTES AS DESCRIBED.

### **12.6** MURCHISON (MKHOLOMBE) TO PORT SHEPSTONE

FROM MURCHISON TAXI RANK TURN LEFT INTO MAIN HARDING ROAD AND TURN LEFT INTO MKHOLOMBE RETURN BACK INTO CROSS MAIN HARDING ROAD INTO PALM ROAD (MERLEWOOD) AND TURN RIGHT (UNKNOWN ROAD) BACK INTO MAIN HARDING ROAD PROCEED TO PASS MARBURG AND TURN LEFT INTO NELSON MANDELA DRIVE PICK AND DROP ALONG THE WAY TURN RIGHT INTO RYDER STREET ANOTHER RIGHT INTO DENNIS SHEPSTONE ROAD AND LEFT INTO CORNER STREET PROCEED AND TURN RIGHT INTO BAZLEY CROSS R102 AND TURN LEFT INTO SINCLAIR ROAD PICK AND DROP INTO ORIBI PLAZA THEN PROCEED INTO AIKEN STREET TURN LEFT ON NELSON MANDELA DRIVE THEN RIGHT INTO RYDER STREET PROCEED INTO PORT SHEPSTONE TAXI RANK AND RETURN BACK USING THE SAME ROUTES AS DESCRIBED.

#### 12.7 MURCHISON TO MARGATE

FROM MURCHISON TAXI RANK TURN LEFT INTO MAIN HARDING ROAD PROCEED AND TURN RIGHT INTO R620 (MARINE DRIVE) PICK AND DROP, UGU MUNICIPALITY, CRESTON COLLEGE, MCDONALD FARM, THE TYDES, TYNERS TURN RIGHT INTO P55 AND PROCEED INTO SOUTH COAST MALL AND TURN BACK INTO P55 TURN RIGHT INTO R102 MARINE DRIVE PROCEED INTO SHELLY BEACH PICK AND DROP ST MICHAEL, UVONGO, SEA SLOPES, MANABA, TURN LEFT NKONGWENI TURN RIGHT INTO MARGATE POLICE STATION AND TURN LEFT INTOMARGATE TAXI RANK AND RETURN BACK USING THE SAME ROUTES AS DESCRIBED WITH PASSENGERS.

# 12.8 MURCHISON (REHOBOTH) TO PORT SHEPSTONE

FROM MURCHISON TAXI RANK TURN RIGHT INTO MAIN HARDING ROAD AND TURN RIGHT INTO D412 ESPERANZER DRIVE PICK AND DROP TO REHOBOTH AND RETURN BACK INTO MAIN HARDING ROAD PROCEED TO MARBURG AND TURN LEFT INTO NELSON MANDELA DRIVE PICK AND DROP ALONG THE WAY TURN RIGHT INTO RYDER STREET ANOTHER RIGHT INTO DENNIS SHEPSTONE ROAD AND LEFT INTO CORNER STREET PROCEED AND TURN PROCEED TO PASS MARBURG AND TURN LEFT INTO NELSON MANDELA DRIVE PICK AND DROP ALONG THE WAY TURN RIGHT INTO RYDER STREET ANOTHER RIGHT INTO DENNIS SHEPSTONE ROAD AND LEFT INTO CORNER STREET PROCEED AND TURN RIGHT INTO BAZLEY CROSS R102 AND TURN LEFT INTO SINCLAIR ROAD PICK AND DROP INTO ORIBI PLAZA THEN PROCEED INTO AIKEN STREET TURN LEFT ON NELSON MANDELA DRIVE THEN RIGHT INTO RYDER STREET PROCEED INTO PORT SHEPSTONE TAXI RANK AND RETURN BACK USING THE SAME ROUTES AS DESCRIBED.

## 12.9 MURCHISON (ORIBI FLATS) TO PORT SHEPSTONE

FROM MURCHISON TAXI RANK TURN LEFT INTO MAIN HARDING ROAD AND TURN LEFT INTO P262 ORIBI FLATS PICK AND DROP PROCEED TO IDWALA MILLS AND RETURN AND TURN LEFT INTO MAIN HARDING ROAD PROCEED TO MARBURG TURN LEFT TO NELSON MANDELA DRIVE



GAZETTE LGKZNG13-2017-JUL

**REGION: ALL** 

## 12.10 MURCHISON (MADAKANE) TO PORT SHEPSTONE

FROM MURCHISON TAXI RANK TURN RIGHT INTO MAIN HARDING ROAD THEN LEFT INTO D1098 INTO MADAKANE AREA PICK AND DROP ALONG THE WAY AND RETURN BACK INTO HARDING MAIN ROAD TURN RIGHT PROCEED INTO MARBURG PICK AND DROP. TURN LEFT INTO NELSON MANDELA DRIVE PICK AND DROP ALONG THE WAY TURN RIGHT INTO RYDER STREET ANOTHER RIGHT INTO DENNIS SHEPSTONE ROAD LEFT INTO CORNER STREET PROCEED AND TURN RIGHT INTO BAZLEY CROSS R102 AND TURN LEFT INTO SINCLAIR ROAD PICK AND DROP INTO ORIBI PLAZA THEN PROCEED INTO AIKEN STREET TURN LEFT ON NELSON MANDELA DRIVE THEN RIGHT IN RYDER STREET PROCEED INTO PORT SHEPSTONE TAXI RANK AND RETURN BACK USING THE SAME ROUTES AS DESCRIBED.



LGKZNG13-2017-JUL **REGION: ALL** 

**Application Number: APP0084892** 

3) Applicant: MM GAMA **ID NO.** 8807145368080

Association: UPPER HLABISA TAXI OWNERS

ASSOCIATION

Existing Licence Holder: NOT APPLICABLE

**ID NO. NOT APPLICABLE** 

Gazette Number: LGKZNG13-2017-JUL 2)

4) Applicant Address: P.O. BOX 143 **HLABISA** 3937

6) **Existing Licence Holder Address:** 

NOT APPLICABLE

Type of application: ADD AUTHORISATIONS/ROUTES

9) Vehicle Type: MIDIBUS LGKZN0603000181

**Operating Licence Number:** 1 X 21 (SEATED) + 0 (STANDING) 10)

11) Region: UMKHANYAKUDE

HLABISA TO HLAMBANYATHI 12.1

> FROM HLABISA TAXI RANK TURN RIGHT ONTO R618 PROCEED STRAIGHT AND TURN RIGHT ONTO P735 PROCEED STRAIGHT AND TURN RIGHT ONTO L1742 PROCEED STRAIGHT UNTIL YOU REACH A DEAD END THEN MAKE A U TURN AND THEN RETURN BACK TO P735, THEN TURN RIGHT AND PROCEED STRAIGHT ONTO P735 TURN RIGHT ONTO L-104 AND PROCEED STRAIGHT UNTIL YOU REACH A DEAD END AND MAKE A U TURN AND RETURN TO P-735 THEN RIGHT PROCEED STRAIGHT UNTIL YOU REACH L-1124 THEN MAKE A U TURN AND RETURN TO HLABISA TAXI RANK. WHILE PICKING UP AND DROPPING OFF PASSENGERS ALONG THE WAY.

- 12.2 FROM HLABISA TAXI RANK TURN RIGHT ON TO R-618 PROCEED STRAIGHT AND TURN RIGHT ON TO P-735, PROCEED STRAIGHT AND TURN RIGHT ON TO L-1742 PROCEED STRAIGHT UNTIL YOU REACH A DEAD END THEN MAKE A U-TURN AND THEN RETURN BACK TO P-735 THEN TURN RIGHT AND PROCEED STRAIGHT ONTO P-735 TURN RIGHT ONTO L-104 AND PROCEED STRAIGHT UNTIL YOU REACH A DEAD END AND MAKE A U-TURN AND RETURN TO P-735 THEN TURN RIGHT PROCEED STRAIGHT UNTIL YOU REACH L-1124 THEN MAKE A U-TURN AND RETURN TO HLABISA TAXI RANK ON THE SAME ROUTE WHILE PICKING AND DROPPING PASSENGERS ALONG THE WAY.
- 12.3 FROM HLABISA TAXI RANK TURN RIGHT ON TO R-618, PROCEED STRAIGHT AND TURN RIGHT ON TO D-2055 PROCEED STRAIGHT AND TURN RIGHT ON TO L-1752, PROCEED STRAIGHT UNTIL YOU REACH A DEAD END, THEN MAKE A U TURN, PROCEED STRAIGHT AND TURN RIGHT ON TO D-2055 PROCEED STRAIGHT AND TURN RIGHT ONTO L-2373 PROCEED STRAIGHT AND TURN RIGHT ONTO L2373 PROCEED STRAIGHT UNTIL YOU REACH A DEAD END AND THEN MAKE A U TURN THEN GO BACK ON THE SAME ROUTE BACK TO HLABISA TAXI RANK. WHILE PICKING UP AND DROPPING OFF PASSENGERS ALONG THE WAY.
- 12.4 HLABISA TO MGANGATHO

FROM HLABISA TAXI RANK TURN RIGHT ON TO R618 PROCEED STRAIGHT AND TURN RIGHT ON TO P735 PROCEED STRAIGHT AND TURN RIGHT ONTO L1752 PROCEED STRAIGHT UNTIL YOU REACH A DEAD END THEN MAKE A U TURN PROCEED STRAIGHT AND TURN RIGHT ON TO D-2055 PROCEED STRAIGHT AND TURN RIGHT ON TO L2373 PROCEED STRAIGHT AND TURN RIGHT ON TO L2373 PROCEED UNTIL YOU REACH A DEAD END AND MAKE A U TURN THEN GO BACK ON THE SAME ROUTE BACK TO HLABISA TAXI RANK WHILE PICKING UP AND DROPING OFF PASSENGERS.

- 12.5 FROM HLABISA TAXI RANK TURN RIGHT ON TO R-618 PROCEED STRAIGHT UNTIL YOU REACH BUXEDEN ON THE ROAD YOU PICKING AND DROPPING AND THEN YOU MAKE A U TURN AT BUXEDEN TO GO BACK TO HLABISA TAXI RANK ON HE SAME ROUTE PICKING AND DROPPING ALONG THE WAY.
- FROM HLABISA TAXI RANK TURN RIGHT ON TO R-618 PROCEED STRAIGHT, THEN TURN RIGHT ONTO 12.6 L-706, PROCEED STRAIGHT UNTIL YOU REACH A DEAD END THEN RETURN ONTO R-618 THEN RIGHT AND PROCEED STRAIGHT, TURN LEFT ONTO D-2460 AND PROCEED STRAIGHT UNTIL YOU REACH A DEAD END AND MAKE A U TURN BACK TO R-618 THEN TURN RIGHT TO HLABISA TAXI RANK ON THE SAME ROUTE WHILE PICKING AND DROPPING PASSENGERS ALONG THE WAY.
- FROM HLABISA TAXI RANK TURN RIGHT ON TO R-618 PROCEED STRAIGHT, THEN TURN RIGHT ON THE CIRCLE, SHORT LEFT TURN ONTO P-451 PROCEED STRAIGHT, TURN RIGHT ONTO D-1905 PROCEED STRAIGHT, TURN RIGHT ONTO L-1326, PROCEED STRAIGHT UNTIL YOU REACH A DEAD END ROAD 12.7 AND MAKE A U TURN PROCEED STRAIGHT TO HLABISA TAXI RANK ONTO THE SAME ROUTE AND PICKING AND DROPPING PASSENGERS ALONG THE WAY.



LGKZNG13-2017-JUL

**REGION: ALL** 

- 12.8 FROM HLABISA TAXI RANK TURN LEFT ON TO R-618 PROCEED STRAIGHT THEN TURN RIGHT ON THE CIRCLE SHORT LEFT TURN ON TO P-451 PROCEED STRAIGHT TURN RIGHT ONTO D-1905 PROCEED STRAIGHT AND TURN RIGHT ONTO L-1729 PROCEED STRAIGHT AND TURN LEFT ON TO L-1993 PROCEED STRAIGHT UNTIL YOU REACH A DEAD END ROAD AND MAKE A U-TURN PROCEED ON THE SAME ROUTE AND TURN LEFT ON TO D-1905 PROCEED STRAIGHT, TURN RIGHT AND JOIN D-1923 PROCEED STRAIGHT UNTIL YOU REACH A DEAD END ROAD AND MAKE A U-TURN PROCEED ON THE SAME ROUTE AND TURN RIGHT JOIN P-475 PROCEED STRAIGHT, TURN LEFT AND JOIN P-453 PROCEED STRAIGHT UP TO HLUHLUWE TAXI RANK AND RETURN BACK TO HLABISA TAXI RANK ON THE SAME ROUTE WHILE PICKING AND DROPPING PASSENGERS ALONG THE WAY
- 12.9 FROM HLABISA TAXI RANK TURN LEFT ONTO R618 PROCEED STRAIGHT PASS NONGOMA STILL ONTO R618 PROCEED STRAIGHT THEN TURN LEFT ONTO R-69 PROCEED STRAIGHT PASS VRYHEID, TURN RIGHT ONTO R-33 AT BLOOD RIVER THEN TURN RIGHT ONTO R-34 PROCEED STRAIGHT PASS UTRECHT AND NEWCASTLE (NO PICK AND DROP WILL BE MADE). AT NEWCASTLE TURN RIGHT ONTO N11 PROCEED STRAIGHT ONTO VOLKRUST (REFESHMENT POINT) NO PICK UP. THEN TURN RIGHT ONTO R-25 PROCEED STRAIGHT TO STANDERTON, HEIDENBURG AND BALFOUR (DROP CAN BE MADE) NO PICK UPS AND PROCEED STRAIGHT, THEN RIGHT ONTO N3 PROCEED STRAIGHT TO JOHANNESBURG AND PASS BOKSBURG, VOSLORUS DROP CAN BE MADE AND THEN TURN LEFT ONTO M2 PROCEED STRAIGHT ALONG M2, THEN TURN LEFT ONTO RISSIK STREET ONTO WOLMARANS STREET, THEN TURN ONTO WANDERERS STREET PROCEED STRAIGHT AND ENTER PARK CITY MAIN TAXI RANK OFF LOAD AND RETURN BACK USING THE SAME ROUTE.
- 12.10 FROM HLABISA TAXI RANK TURN RIGHT ONTO R-618 PROCEED STRAIGHT, TURN RIGHT BEFORE HIGHWAY BRIDGE JOIN N2 PROCEED STRAIGHT PASS PONGOLA AND PROCEED STRAIGHT PASS PIET RETIEF PROCEED STRAIGHT ERMELO, BETHAL, TRICHARDT, KINNROSS JOIN N2 AND LEANDRA, PROCEED STRAIGHT THEN TURN RIGHT AT GOLF SPORT ON TO N17 PASS SPRINGS PROCEED STRAIGHT, TURN RIGHT ON TO N3 PROCEED STRAIGHT, THEN TURN LEFT ON TO ROCKEY STREET PROCEED STRAIGHT, TURN RIGHT ON TO HARRISON STREET PROCEED STRAIGHT THEN TURN LEFT ON TO DEVILLIERS STREET PROCEED STRAIGHT THEN TURN LEFT ON TO WANDERERS STREET PROCEED STRAIGHT AND ENTER PARK CITY MAIN TAXI RANK, OFF LOAD AND LOAD, RETURN BACK USING THE SAME ROUTE



LGKZNG13-2017-JUL

**REGION: ALL** 

1) Application Number: APP0084923

**Applicant:** MM GAMA **ID NO.** 8807145368080

Association: UPPER HLABISA TAXI OWNERS

**ASSOCIATION** 

5) Existing Licence Holder: NOT APPLICABLE

**ID NO.** NOT APPLICABLE

2) Gazette Number: LGKZNG13-2017-JUL

4) Applicant Address: P.O. BOX 143 HLABISA 3937

6) Existing Licence Holder Address:

NOT APPLICABLE

7) Type of application: ADD AUTHORISATIONS/ROUTES

9) Vehicle Type: MINIBUS

8) Operating Licence Number: LGKZN0603000309

**10)** 1 X 15 (SEATED) + 0 (STANDING)

11) Region: UMKHANYAKUDE

12.1 HLABISA TO HLAMBANYATHI

FROM HLABISA TAXI RANK TURN RIGHT ONTO R618 PROCEED STRAIGHT AND TURN RIGHT ONTO P735 PROCEED STRAIGHT AND TURN RIGHT ONTO L1742 PROCEED STRAIGHT UNTIL YOU REACH A DEAD END THEN MAKE A U TURN AND THEN RETURN BACK TO P735, THEN TURN RIGHT AND PROCEED STRAIGHT ONTO P735 TURN RIGHT ONTO L-104 AND PROCEED STRAIGHT UNTIL YOU REACH A DEAD END AND MAKE A U TURN AND RETURN TO P-735 THEN RIGHT PROCEED STRAIGHT UNTIL YOU REACH L-1124 THEN MAKE A U TURN AND RETURN TO HLABISA TAXI RANK. WHILE PICKING UP AND DROPPING OFF PASSENGERS ALONG THE WAY.

- FROM HLABISA TAXI RANK TURN RIGHT ON TO R-618 PROCEED STRAIGHT AND TURN RIGHT ON TO P-735, PROCEED STRAIGHT AND TURN RIGHT ON TO L-1742 PROCEED STRAIGHT UNTIL YOU REACH A DEAD END THEN MAKE A U-TURN AND THEN RETURN BACK TO P-735 THEN TURN RIGHT AND PROCEED STRAIGHT ONTO P-735 TURN RIGHT ONTO L-104 AND PROCEED STRAIGHT UNTIL YOU REACH A DEAD END AND MAKE A U-TURN AND RETURN TO P-735 THEN TURN RIGHT PROCEED STRAIGHT UNTIL YOU REACH L-1124 THEN MAKE A U-TURN AND RETURN TO HLABISA TAXI RANK ON THE SAME ROUTE WHILE PICKING AND DROPPING PASSENGERS ALONG THE WAY.
- 12.3 FROM HLABISA TAXI RANK TURN RIGHT ON TO R-618, PROCEED STRAIGHT AND TURN RIGHT ON TO D2055 PROCEED STRAIGHT AND TURN RIGHT ON TO L-1752, PROCEED STRAIGHT UNTIL YOU REACH A
  DEAD END, THEN MAKE A U TURN, PROCEED STRAIGHT AND TURN RIGHT ON TO D-2055 PROCEED
  STRAIGHT AND TURN RIGHT ONTO L-2373 PROCEED STRAIGHT AND TURN RIGHT ONTO L2373
  PROCEED STRAIGHT UNTIL YOU REACH A DEAD END AND THEN MAKE A U TURN THEN GO BACK ON
  THE SAME ROUTE BACK TO HLABISA TAXI RANK. WHILE PICKING UP AND DROPPING OFF
  PASSENGERS ALONG THE WAY.
- 12.4 HLABISA TO MGANGATHO

FROM HLABISA TAXI RANK TURN RIGHT ON TO R618 PROCEED STRAIGHT AND TURN RIGHT ON TO P735 PROCEED STRAIGHT AND TURN RIGHT ONTO L1752 PROCEED STRAIGHT UNTIL YOU REACH A DEAD END THEN MAKE A U TURN PROCEED STRAIGHT AND TURN RIGHT ON TO D-2055 PROCEED STRAIGHT AND TURN RIGHT ON TO L2373 PROCEED UNTIL YOU REACH A DEAD END AND MAKE A U TURN THEN GO BACK ON THE SAME ROUTE BACK TO HLABISA TAXI RANK WHILE PICKING UP AND DROPING OFF PASSENGERS.

- 12.5 FROM HLABISA TAXI RANK TURN RIGHT ON TO R-618 PROCEED STRAIGHT, THEN TURN RIGHT ONTO L-706, PROCEED STRAIGHT UNTIL YOU REACH A DEAD END THEN RETURN ONTO R-618 THEN RIGHT AND PROCEED STRAIGHT, TURN LEFT ONTO D-2460 AND PROCEED STRAIGHT UNTIL YOU REACH A DEAD END AND MAKE A U TURN BACK TO R-618 THEN TURN RIGHT TO HLABISA TAXI RANK ON THE SAME ROUTE WHILE PICKING AND DROPPING PASSENGERS ALONG THE WAY.
- 12.6 FROM HLABISA TAXI RANK TURN RIGHT ON TO R-618 PROCEED STRAIGHT, THEN TURN RIGHT ON THE CIRCLE, SHORT LEFT TURN ONTO P-451 PROCEED STRAIGHT, TURN RIGHT ONTO D-1905 PROCEED STRAIGHT, TURN RIGHT ONTO L-1326, PROCEED STRAIGHT UNTIL YOU REACH A DEAD END ROAD AND MAKE A U TURN PROCEED STRAIGHT TO HLABISA TAXI RANK ONTO THE SAME ROUTE AND PICKING AND DROPPING PASSENGERS ALONG THE WAY.



LGKZNG13-2017-JUL

**REGION: ALL** 

12.7 FROM HLABISA TAXI RANK TURN LEFT ON TO R-618 PROCEED STRAIGHT THEN TURN RIGHT ON THE CIRCLE SHORT LEFT TURN ON TO P-451 PROCEED STRAIGHT TURN RIGHT ONTO D-1905 PROCEED STRAIGHT AND TURN RIGHT ONTO L-1729 PROCEED STRAIGHT AND TURN LEFT ON TO L-1993 PROCEED STRAIGHT UNTIL YOU REACH A DEAD END ROAD AND MAKE A U-TURN PROCEED ON THE SAME ROUTE AND TURN LEFT ON TO D-1905 PROCEED STRAIGHT, TURN RIGHT AND JOIN D-1923 PROCEED STRAIGHT UNTIL YOU REACH A DEAD END ROAD AND MAKE A U-TURN PROCEED ON THE SAME ROUTE AND TURN RIGHT JOIN P-475 PROCEED STRAIGHT, TURN LEFT AND JOIN P-453 PROCEED STRAIGHT UP TO HLUHLUWE TAXI RANK AND RETURN BACK TO HLABISA TAXI RANK ON THE SAME ROUTE WHILE PICKING AND DROPPING PASSENGERS ALONG THE WAY 12.8 FROM HLABISA TAXI RANK TURN LEFT ONTO R618 PROCEED STRAIGHT PASS NONGOMA STILL ONTO R618 PROCEED STRAIGHT THEN TURN LEFT ONTO R-69 PROCEED STRAIGHT PASS VRYHEID, TURN RIGHT ONTO R-33 AT BLOOD RIVER THEN TURN RIGHT ONTO R-34 PROCEED STRAIGHT PASS UTRECHT AND NEWCASTLE (NO PICK AND DROP WILL BE MADE). AT NEWCASTLE TURN RIGHT ONTO N11 PROCEED STRAIGHT ONTO VOLKRUST (REFESHMENT POINT) NO PICK UP. THEN TURN RIGHT ONTO R-25 PROCEED STRAIGHT TO STANDÈRTON, HEIDENBURG AND BALFOUR (DROP CAN BE MADE) NO PICK UPS AND PROCEED STRAIGHT, THEN RIGHT ONTO N3 PROCEED STRAIGHT TO JOHANNESBURG AND PASS BOKSBURG, VOSLORUS DROP CAN BE MADE AND THEN TURN LEFT ONTO M2 PROCEED STRAIGHT ALONG M2, THEN TURN LEFT ONTO RISSIK STREET ONTO WOLMARANS STREET, THEN TURN ONTO WANDERERS STREET PROCEED STRAIGHT AND ENTER PARK CITY MAIN TAXI RANK OFF LOAD AND RETURN BACK USING THE SAME ROUTE. 12.9 FROM HLABISA TAXI RANK TURN RIGHT ONTO R-618 PROCEED STRAIGHT, TURN RIGHT BEFORE HIGHWAY BRIDGE JOIN N2 PROCEED STRAIGHT PASS PONGOLA AND PROCEED STRAIGHT PASS PIET RETIEF PROCEED STRAIGHT ERMELO, BETHAL, TRICHARDT, KINNROSS JOIN N2 AND LEANDRA, PROCEED STRAIGHT THEN TURN RIGHT AT GOLF SPORT ON TO N17 PASS SPRINGS PROCEED STRAIGHT, TURN RIGHT ON TO N3 PROCEED STRAIGHT, THEN TURN LEFT ON TO ROCKEY STREET PROCEED STRAIGHT, TURN RIGHT ON TO HARRISON STREET PROCEED STRAIGHT THEN TURN LEFT ON TO DEVILLIERS STREET PROCEED STRAIGHT THEN TURN LEFT ON TO WANDERERS STREET PROCEED STRAIGHT AND ENTER PARK CITY MAIN TAXI RANK, OFF LOAD AND LOAD, RETURN BACK USING THE SAME ROUTE 12.10 FROM HLABISA TAXI RANK TURN RIGHT ON TO R-618 PROCEED STRAIGHT UNTIL YOU REACH

BUXEDEN ON THE ROAD YOU PICKING AND DROPPING AND THEN YOU MAKE A U TURN AT BUXEDEN TO GO BACK TO HLABISA TAXI RANK ON HE SAME ROUTE PICKING AND DROPPING ALONG THE WAY.



LGKZNG13-2017-JUL REGION: ALL

1) Application Number: APP0084926

3) Applicant: PT MPANZA ID NO. 7404185411086

Association: UPPER HLABISA TAXI OWNERS

**ASSOCIATION** 

5) Existing Licence Holder: NOT APPLICABLE

**ID NO.** NOT APPLICABLE

2) Gazette Number: LGKZNG13-2017-JUL

4) Applicant Address: P. O. BOX 54 HLABISA 3937

6) Existing Licence Holder Address:

Operating Licence Number: LGKZN0603000212

NOT APPLICABLE

7) Type of application: ADD AUTHORISATIONS/ROUTES

9) Vehicle Type: MINIBUS 10) 1 X 15 (SEATED) + 0 (STANDING)

11) Region: UMKHANYAKUDE

12.1 HLABISA TO HLAMBANYATHI

FROM HLABISA TAXI RANK TURN RIGHT ONTO R618 PROCEED STRAIGHT AND TURN RIGHT ONTO P735 PROCEED STRAIGHT AND TURN RIGHT ONTO L1742 PROCEED STRAIGHT UNTIL YOU REACH A DEAD END THEN MAKE A U TURN AND THEN RETURN BACK TO P735, THEN TURN RIGHT AND PROCEED STRAIGHT ONTO P735 TURN RIGHT ONTO L-104 AND PROCEED STRAIGHT UNTIL YOU REACH A DEAD END AND MAKE A U TURN AND RETURN TO P-735 THEN RIGHT PROCEED STRAIGHT UNTIL YOU REACH L-1124 THEN MAKE A U TURN AND RETURN TO HLABISA TAXI RANK. WHILE PICKING UP AND DROPPING OFF PASSENGERS ALONG THE WAY.

- FROM HLABISA TAXI RANK TURN RIGHT ON TO R-618 PROCEED STRAIGHT AND TURN RIGHT ON TO P-735, PROCEED STRAIGHT AND TURN RIGHT ON TO L-1742 PROCEED STRAIGHT UNTIL YOU REACH A DEAD END THEN MAKE A U-TURN AND THEN RETURN BACK TO P-735 THEN TURN RIGHT AND PROCEED STRAIGHT ONTO P-735 TURN RIGHT ONTO L-104 AND PROCEED STRAIGHT UNTIL YOU REACH A DEAD END AND MAKE A U-TURN AND RETURN TO P-735 THEN TURN RIGHT PROCEED STRAIGHT UNTIL YOU REACH L-1124 THEN MAKE A U-TURN AND RETURN TO HLABISA TAXI RANK ON THE SAME ROUTE WHILE PICKING AND DROPPING PASSENGERS ALONG THE WAY.
- 12.3 FROM HLABISA TAXI RANK TURN RIGHT ON TO R-618, PROCEED STRAIGHT AND TURN RIGHT ON TO D2055 PROCEED STRAIGHT AND TURN RIGHT ON TO L-1752, PROCEED STRAIGHT UNTIL YOU REACH A
  DEAD END, THEN MAKE A U TURN, PROCEED STRAIGHT AND TURN RIGHT ON TO D-2055 PROCEED
  STRAIGHT AND TURN RIGHT ONTO L-2373 PROCEED STRAIGHT AND TURN RIGHT ONTO L2373
  PROCEED STRAIGHT UNTIL YOU REACH A DEAD END AND THEN MAKE A U TURN THEN GO BACK ON
  THE SAME ROUTE BACK TO HLABISA TAXI RANK. WHILE PICKING UP AND DROPPING OFF
  PASSENGERS ALONG THE WAY.
- 12.4 HLABISA TO MGANGATHO

FROM HLABISA TAXI RANK TURN RIGHT ON TO R618 PROCEED STRAIGHT AND TURN RIGHT ON TO P735 PROCEED STRAIGHT AND TURN RIGHT ONTO L1752 PROCEED STRAIGHT UNTIL YOU REACH A DEAD END THEN MAKE A U TURN PROCEED STRAIGHT AND TURN RIGHT ON TO D-2055 PROCEED STRAIGHT AND TURN RIGHT ON TO L2373 PROCEED UNTIL YOU REACH A DEAD END AND MAKE A U TURN THEN GO BACK ON THE SAME ROUTE BACK TO HLABISA TAXI RANK WHILE PICKING UP AND DROPING OFF PASSENGERS.

- 12.5 FROM HLABISA TAXI RANK TURN RIGHT ON TO R-618 PROCEED STRAIGHT, THEN TURN RIGHT ONTO L-706, PROCEED STRAIGHT UNTIL YOU REACH A DEAD END THEN RETURN ONTO R-618 THEN RIGHT AND PROCEED STRAIGHT, TURN LEFT ONTO D-2460 AND PROCEED STRAIGHT UNTIL YOU REACH A DEAD END AND MAKE A U TURN BACK TO R-618 THEN TURN RIGHT TO HLABISA TAXI RANK ON THE SAME ROUTE WHILE PICKING AND DROPPING PASSENGERS ALONG THE WAY.
- 12.6 FROM HLABISA TAXI RANK TURN RIGHT ON TO R-618 PROCEED STRAIGHT, THEN TURN RIGHT ON THE CIRCLE, SHORT LEFT TURN ONTO P-451 PROCEED STRAIGHT, TURN RIGHT ONTO D-1905 PROCEED STRAIGHT, TURN RIGHT ONTO L-1326, PROCEED STRAIGHT UNTIL YOU REACH A DEAD END ROAD AND MAKE A U TURN PROCEED STRAIGHT TO HLABISA TAXI RANK ONTO THE SAME ROUTE AND PICKING AND DROPPING PASSENGERS ALONG THE WAY.



LGKZNG13-2017-JUL

**REGION: ALL** 

12.7 FROM HLABISA TAXI RANK TURN LEFT ON TO R-618 PROCEED STRAIGHT THEN TURN RIGHT ON THE CIRCLE SHORT LEFT TURN ON TO P-451 PROCEED STRAIGHT TURN RIGHT ONTO D-1905 PROCEED STRAIGHT AND TURN RIGHT ONTO L-1729 PROCEED STRAIGHT AND TURN LEFT ON TO L-1993 PROCEED STRAIGHT UNTIL YOU REACH A DEAD END ROAD AND MAKE A U-TURN PROCEED ON THE SAME ROUTE AND TURN LEFT ON TO D-1905 PROCEED STRAIGHT, TURN RIGHT AND JOIN D-1923 PROCEED STRAIGHT UNTIL YOU REACH A DEAD END ROAD AND MAKE A U-TURN PROCEED ON THE SAME ROUTE AND TURN RIGHT JOIN P-475 PROCEED STRAIGHT, TURN LEFT AND JOIN P-453 PROCEED STRAIGHT UP TO HLUHLUWE TAXI RANK AND RETURN BACK TO HLABISA TAXI RANK ON THE SAME ROUTE WHILE PICKING AND DROPPING PASSENGERS ALONG THE WAY 12.8 FROM HLABISA TAXI RANK TURN LEFT ONTO R618 PROCEED STRAIGHT PASS NONGOMA STILL ONTO R618 PROCEED STRAIGHT THEN TURN LEFT ONTO R-69 PROCEED STRAIGHT PASS VRYHEID, TURN RIGHT ONTO R-33 AT BLOOD RIVER THEN TURN RIGHT ONTO R-34 PROCEED STRAIGHT PASS UTRECHT AND NEWCASTLE (NO PICK AND DROP WILL BE MADE). AT NEWCASTLE TURN RIGHT ONTO N11 PROCEED STRAIGHT ONTO VOLKRUST (REFESHMENT POINT) NO PICK UP. THEN TURN RIGHT ONTO R-25 PROCEED STRAIGHT TO STANDÈRTON, HEIDENBURG AND BALFOUR (DROP CAN BE MADE) NO PICK UPS AND PROCEED STRAIGHT, THEN RIGHT ONTO N3 PROCEED STRAIGHT TO JOHANNESBURG AND PASS BOKSBURG, VOSLORUS DROP CAN BE MADE AND THEN TURN LEFT ONTO M2 PROCEED STRAIGHT ALONG M2, THEN TURN LEFT ONTO RISSIK STREET ONTO WOLMARANS STREET, THEN TURN ONTO WANDERERS STREET PROCEED STRAIGHT AND ENTER PARK CITY MAIN TAXI RANK OFF LOAD AND RETURN BACK USING THE SAME ROUTE. 12.9 FROM HLABISA TAXI RANK TURN RIGHT ONTO R-618 PROCEED STRAIGHT, TURN RIGHT BEFORE HIGHWAY BRIDGE JOIN N2 PROCEED STRAIGHT PASS PONGOLA AND PROCEED STRAIGHT PASS PIET RETIEF PROCEED STRAIGHT ERMELO, BETHAL, TRICHARDT, KINNROSS JOIN N2 AND LEANDRA, PROCEED STRAIGHT THEN TURN RIGHT AT GOLF SPORT ON TO N17 PASS SPRINGS PROCEED STRAIGHT, TURN RIGHT ON TO N3 PROCEED STRAIGHT, THEN TURN LEFT ON TO ROCKEY STREET PROCEED STRAIGHT, TURN RIGHT ON TO HARRISON STREET PROCEED STRAIGHT THEN TURN LEFT ON TO DEVILLIERS STREET PROCEED STRAIGHT THEN TURN LEFT ON TO WANDERERS STREET PROCEED STRAIGHT AND ENTER PARK CITY MAIN TAXI RANK, OFF LOAD AND LOAD, RETURN BACK USING THE SAME ROUTE 12.10 FROM HLABISA TAXI RANK TURN RIGHT ON TO R-618 PROCEED STRAIGHT UNTIL YOU REACH BUXEDEN ON THE ROAD YOU PICKING AND DROPPING AND THEN YOU MAKE A U TURN AT BUXEDEN

TO GO BACK TO HLABISA TAXI RANK ON HE SAME ROUTE PICKING AND DROPPING ALONG THE WAY.

9)



**GAZETTE** 

LGKZNG13-2017-JUL **REGION: ALL** 

- **Application Number: APP0084986**
- **Applicant: WS NTSHANGASE** 3) ID NO. 6809205810086

Association: UPPER HLABISA TAXI OWNERS

ASSOCIATION

Existing Licence Holder: NOT APPLICABLE

**ID NO. NOT APPLICABLE** 

Gazette Number: LGKZNG13-2017-JUL 2)

- 4) Applicant Address: P. O. BOX 209 **HLABISA** 3937
- 6) **Existing Licence Holder Address:** NOT APPLICABLE
- Type of application: ADD AUTHORISATIONS/ROUTES
- Vehicle Type: MINIBUS

- **Operating Licence Number:** LGKZN0603000257
- 1 X 14 (SEATED) + 0 (STANDING) 10)

- 11) Region: UMKHANYAKUDE
- HLABISA TO HLAMBANYATHI 12.1

FROM HLABISA TAXI RANK TURN RIGHT ONTO R618 PROCEED STRAIGHT AND TURN RIGHT ONTO P735 PROCEED STRAIGHT AND TURN RIGHT ONTO L1742 PROCEED STRAIGHT UNTIL YOU REACH A DEAD END THEN MAKE A U TURN AND THEN RETURN BACK TO P735, THEN TURN RIGHT AND PROCEED STRAIGHT ONTO P735 TURN RIGHT ONTO L-104 AND PROCEED STRAIGHT UNTIL YOU REACH A DEAD END AND MAKE A U TURN AND RETURN TO P-735 THEN RIGHT PROCEED STRAIGHT UNTIL YOU REACH L-1124 THEN MAKE A U TURN AND RETURN TO HLABISA TAXI RANK. WHILE PICKING UP AND DROPPING OFF PASSENGERS ALONG THE WAY.

- 12.2 FROM HLABISA TAXI RANK TURN RIGHT ON TO R-618 PROCEED STRAIGHT AND TURN RIGHT ON TO P-735, PROCEED STRAIGHT AND TURN RIGHT ON TO L-1742 PROCEED STRAIGHT UNTIL YOU REACH A DEAD END THEN MAKE A U-TURN AND THEN RETURN BACK TO P-735 THEN TURN RIGHT AND PROCEED STRAIGHT ONTO P-735 TURN RIGHT ONTO L-104 AND PROCEED STRAIGHT UNTIL YOU REACH A DEAD END AND MAKE A U-TURN AND RETURN TO P-735 THEN TURN RIGHT PROCEED STRAIGHT UNTIL YOU REACH L-1124 THEN MAKE A U-TURN AND RETURN TO HLABISA TAXI RANK ON THE SAME ROUTE WHILE PICKING AND DROPPING PASSENGERS ALONG THE WAY.
- 12.3 FROM HLABISA TAXI RANK TURN RIGHT ON TO R-618, PROCEED STRAIGHT AND TURN RIGHT ON TO D-2055 PROCEED STRAIGHT AND TURN RIGHT ON TO L-1752, PROCEED STRAIGHT UNTIL YOU REACH A DEAD END, THEN MAKE A U TURN, PROCEED STRAIGHT AND TURN RIGHT ON TO D-2055 PROCEED STRAIGHT AND TURN RIGHT ONTO L-2373 PROCEED STRAIGHT AND TURN RIGHT ONTO L2373 PROCEED STRAIGHT UNTIL YOU REACH A DEAD END AND THEN MAKE A U TURN THEN GO BACK ON THE SAME ROUTE BACK TO HLABISA TAXI RANK. WHILE PICKING UP AND DROPPING OFF PASSENGERS ALONG THE WAY.
- 12.4 HLABISA TO MGANGATHO

FROM HLABISA TAXI RANK TURN RIGHT ON TO R618 PROCEED STRAIGHT AND TURN RIGHT ON TO P735 PROCEED STRAIGHT AND TURN RIGHT ONTO L1752 PROCEED STRAIGHT UNTIL YOU REACH A DEAD END THEN MAKE A U TURN PROCEED STRAIGHT AND TURN RIGHT ON TO D-2055 PROCEED STRAIGHT AND TURN RIGHT ON TO L2373 PROCEED STRAIGHT AND TURN RIGHT ON TO L2373 PROCEED UNTIL YOU REACH A DEAD END AND MAKE A U TURN THEN GO BACK ON THE SAME ROUTE BACK TO HLABISA TAXI RANK WHILE PICKING UP AND DROPING OFF PASSENGERS.

- 12.5 FROM HLABISA TAXI RANK TURN RIGHT ON TO R-618 PROCEED STRAIGHT UNTIL YOU REACH BUXEDEN ON THE ROAD YOU PICKING AND DROPPING AND THEN YOU MAKE A U TURN AT BUXEDEN TO GO BACK TO HLABISA TAXI RANK ON HE SAME ROUTE PICKING AND DROPPING ALONG THE WAY.
- FROM HLABISA TAXI RANK TURN RIGHT ON TO R-618 PROCEED STRAIGHT, THEN TURN RIGHT ONTO 12.6 L-706, PROCEED STRAIGHT UNTIL YOU REACH A DEAD END THEN RETURN ONTO R-618 THEN RIGHT AND PROCEED STRAIGHT, TURN LEFT ONTO D-2460 AND PROCEED STRAIGHT UNTIL YOU REACH A DEAD END AND MAKE A U TURN BACK TO R-618 THEN TURN RIGHT TO HLABISA TAXI RANK ON THE SAME ROUTE WHILE PICKING AND DROPPING PASSENGERS ALONG THE WAY.
- FROM HLABISA TAXI RANK TURN RIGHT ON TO R-618 PROCEED STRAIGHT, THEN TURN RIGHT ON THE CIRCLE, SHORT LEFT TURN ONTO P-451 PROCEED STRAIGHT, TURN RIGHT ONTO D-1905 PROCEED STRAIGHT, TURN RIGHT ONTO L-1326, PROCEED STRAIGHT UNTIL YOU REACH A DEAD END ROAD 12.7 AND MAKE A U TURN PROCEED STRAIGHT TO HLABISA TAXI RANK ONTO THE SAME ROUTE AND PICKING AND DROPPING PASSENGERS ALONG THE WAY.



LGKZNG13-2017-JUL

**REGION: ALL** 

- 12.8 FROM HLABISA TAXI RANK TURN LEFT ON TO R-618 PROCEED STRAIGHT THEN TURN RIGHT ON THE CIRCLE SHORT LEFT TURN ON TO P-451 PROCEED STRAIGHT TURN RIGHT ONTO D-1905 PROCEED STRAIGHT AND TURN RIGHT ONTO L-1729 PROCEED STRAIGHT AND TURN LEFT ON TO L-1993 PROCEED STRAIGHT UNTIL YOU REACH A DEAD END ROAD AND MAKE A U-TURN PROCEED ON THE SAME ROUTE AND TURN LEFT ON TO D-1905 PROCEED STRAIGHT, TURN RIGHT AND JOIN D-1923 PROCEED STRAIGHT UNTIL YOU REACH A DEAD END ROAD AND MAKE A U-TURN PROCEED ON THE SAME ROUTE AND TURN RIGHT JOIN P-475 PROCEED STRAIGHT, TURN LEFT AND JOIN P-453 PROCEED STRAIGHT UP TO HLUHLUWE TAXI RANK AND RETURN BACK TO HLABISA TAXI RANK ON THE SAME ROUTE WHILE PICKING AND DROPPING PASSENGERS ALONG THE WAY
- 12.9 FROM HLABISA TAXI RANK TURN LEFT ONTO R618 PROCEED STRAIGHT PASS NONGOMA STILL ONTO R618 PROCEED STRAIGHT THEN TURN LEFT ONTO R-69 PROCEED STRAIGHT PASS VRYHEID, TURN RIGHT ONTO R-33 AT BLOOD RIVER THEN TURN RIGHT ONTO R-34 PROCEED STRAIGHT PASS UTRECHT AND NEWCASTLE (NO PICK AND DROP WILL BE MADE). AT NEWCASTLE TURN RIGHT ONTO N11 PROCEED STRAIGHT ONTO VOLKRUST (REFESHMENT POINT) NO PICK UP. THEN TURN RIGHT ONTO R-25 PROCEED STRAIGHT TO STANDERTON, HEIDENBURG AND BALFOUR (DROP CAN BE MADE) NO PICK UPS AND PROCEED STRAIGHT, THEN RIGHT ONTO N3 PROCEED STRAIGHT TO JOHANNESBURG AND PASS BOKSBURG, VOSLORUS DROP CAN BE MADE AND THEN TURN LEFT ONTO M2 PROCEED STRAIGHT ALONG M2, THEN TURN LEFT ONTO RISSIK STREET ONTO WOLMARANS STREET, THEN TURN ONTO WANDERERS STREET PROCEED STRAIGHT AND ENTER PARK CITY MAIN TAXI RANK OFF LOAD AND RETURN BACK USING THE SAME ROUTE.
- 12.10 FROM HLABISA TAXI RANK TURN RIGHT ONTO R-618 PROCEED STRAIGHT, TURN RIGHT BEFORE HIGHWAY BRIDGE JOIN N2 PROCEED STRAIGHT PASS PONGOLA AND PROCEED STRAIGHT PASS PIET RETIEF PROCEED STRAIGHT ERMELO, BETHAL, TRICHARDT, KINNROSS JOIN N2 AND LEANDRA, PROCEED STRAIGHT THEN TURN RIGHT AT GOLF SPORT ON TO N17 PASS SPRINGS PROCEED STRAIGHT, TURN RIGHT ON TO N3 PROCEED STRAIGHT, THEN TURN LEFT ON TO ROCKEY STREET PROCEED STRAIGHT, TURN RIGHT ON TO HARRISON STREET PROCEED STRAIGHT THEN TURN LEFT ON TO DEVILLIERS STREET PROCEED STRAIGHT THEN TURN LEFT ON TO WANDERERS STREET PROCEED STRAIGHT AND ENTER PARK CITY MAIN TAXI RANK, OFF LOAD AND LOAD, RETURN BACK USING THE SAME ROUTE



LGKZNG13-2017-JUL REGION: ALL

1) Application Number: APP0085153

 Applicant: MSB MBATHA ID NO. 5810105607086

Association: UPPER HLABISA TAXI OWNERS

**ASSOCIATION** 

5) Existing Licence Holder: NOT APPLICABLE

**ID NO.** NOT APPLICABLE

2) Gazette Number: LGKZNG13-2017-JUL

4) Applicant Address: P O BOX 256 HLABISA 3937

6) Existing Licence Holder Address:

NOT APPLICABLE

7) Type of application: ADD AUTHORISATIONS/ROUTES

9) Vehicle Type: MINIBUS

8) Operating Licence Number: LGKZN0603000210

**10)** 1 X 15 (SEATED) + 0 (STANDING)

11) Region: UMKHANYAKUDE

12.1 HLABISA TO HLAMBANYATHI

FROM HLABISA TAXI RANK TURN RIGHT ONTO R618 PROCEED STRAIGHT AND TURN RIGHT ONTO P735 PROCEED STRAIGHT AND TURN RIGHT ONTO L1742 PROCEED STRAIGHT UNTIL YOU REACH A DEAD END THEN MAKE A U TURN AND THEN RETURN BACK TO P735, THEN TURN RIGHT AND PROCEED STRAIGHT ONTO P735 TURN RIGHT ONTO L-104 AND PROCEED STRAIGHT UNTIL YOU REACH A DEAD END AND MAKE A U TURN AND RETURN TO P-735 THEN RIGHT PROCEED STRAIGHT UNTIL YOU REACH L-1124 THEN MAKE A U TURN AND RETURN TO HLABISA TAXI RANK. WHILE PICKING UP AND DROPPING OFF PASSENGERS ALONG THE WAY.

- FROM HLABISA TAXI RANK TURN RIGHT ON TO R-618 PROCEED STRAIGHT AND TURN RIGHT ON TO P-735, PROCEED STRAIGHT AND TURN RIGHT ON TO L-1742 PROCEED STRAIGHT UNTIL YOU REACH A DEAD END THEN MAKE A U-TURN AND THEN RETURN BACK TO P-735 THEN TURN RIGHT AND PROCEED STRAIGHT ONTO P-735 TURN RIGHT ONTO L-104 AND PROCEED STRAIGHT UNTIL YOU REACH A DEAD END AND MAKE A U-TURN AND RETURN TO P-735 THEN TURN RIGHT PROCEED STRAIGHT UNTIL YOU REACH L-1124 THEN MAKE A U-TURN AND RETURN TO HLABISA TAXI RANK ON THE SAME ROUTE WHILE PICKING AND DROPPING PASSENGERS ALONG THE WAY.
- 12.3 FROM HLABISA TAXI RANK TURN RIGHT ON TO R-618, PROCEED STRAIGHT AND TURN RIGHT ON TO D2055 PROCEED STRAIGHT AND TURN RIGHT ON TO L-1752, PROCEED STRAIGHT UNTIL YOU REACH A
  DEAD END, THEN MAKE A U TURN, PROCEED STRAIGHT AND TURN RIGHT ON TO D-2055 PROCEED
  STRAIGHT AND TURN RIGHT ONTO L-2373 PROCEED STRAIGHT AND TURN RIGHT ONTO L2373
  PROCEED STRAIGHT UNTIL YOU REACH A DEAD END AND THEN MAKE A U TURN THEN GO BACK ON
  THE SAME ROUTE BACK TO HLABISA TAXI RANK. WHILE PICKING UP AND DROPPING OFF
  PASSENGERS ALONG THE WAY.
- 12.4 HLABISA TO MGANGATHO

FROM HLABISA TAXI RANK TURN RIGHT ON TO R618 PROCEED STRAIGHT AND TURN RIGHT ON TO P735 PROCEED STRAIGHT AND TURN RIGHT ONTO L1752 PROCEED STRAIGHT UNTIL YOU REACH A DEAD END THEN MAKE A U TURN PROCEED STRAIGHT AND TURN RIGHT ON TO D-2055 PROCEED STRAIGHT AND TURN RIGHT ON TO L2373 PROCEED UNTIL YOU REACH A DEAD END AND MAKE A U TURN THEN GO BACK ON THE SAME ROUTE BACK TO HLABISA TAXI RANK WHILE PICKING UP AND DROPING OFF PASSENGERS.

- 12.5 FROM HLABISA TAXI RANK TURN RIGHT ON TO R-618 PROCEED STRAIGHT UNTIL YOU REACH BUXEDEN ON THE ROAD YOU PICKING AND DROPPING AND THEN YOU MAKE A U TURN AT BUXEDEN TO GO BACK TO HLABISA TAXI RANK ON HE SAME ROUTE PICKING AND DROPPING ALONG THE WAY.
- 12.6 FROM HLABISA TAXI RANK TURN RIGHT ON TO R-618 PROCEED STRAIGHT, THEN TURN RIGHT ONTO L-706, PROCEED STRAIGHT UNTIL YOU REACH A DEAD END THEN RETURN ONTO R-618 THEN RIGHT AND PROCEED STRAIGHT, TURN LEFT ONTO D-2460 AND PROCEED STRAIGHT UNTIL YOU REACH A DEAD END AND MAKE A U TURN BACK TO R-618 THEN TURN RIGHT TO HLABISA TAXI RANK ON THE SAME ROUTE WHILE PICKING AND DROPPING PASSENGERS ALONG THE WAY.
- 12.7 FROM HLABISA TAXI RANK TURN RIGHT ON TO R-618 PROCEED STRAIGHT, THEN TURN RIGHT ON THE CIRCLE, SHORT LEFT TURN ONTO P-451 PROCEED STRAIGHT, TURN RIGHT ONTO D-1905 PROCEED STRAIGHT, TURN RIGHT ONTO L-1326, PROCEED STRAIGHT UNTIL YOU REACH A DEAD END ROAD AND MAKE A U TURN PROCEED STRAIGHT TO HLABISA TAXI RANK ONTO THE SAME ROUTE AND PICKING AND DROPPING PASSENGERS ALONG THE WAY.



LGKZNG13-2017-JUL

**REGION: ALL** 

- 12.8 FROM HLABISA TAXI RANK TURN LEFT ON TO R-618 PROCEED STRAIGHT THEN TURN RIGHT ON THE CIRCLE SHORT LEFT TURN ON TO P-451 PROCEED STRAIGHT TURN RIGHT ONTO D-1905 PROCEED STRAIGHT AND TURN RIGHT ONTO L-1729 PROCEED STRAIGHT AND TURN LEFT ON TO L-1993 PROCEED STRAIGHT UNTIL YOU REACH A DEAD END ROAD AND MAKE A U-TURN PROCEED ON THE SAME ROUTE AND TURN LEFT ON TO D-1905 PROCEED STRAIGHT, TURN RIGHT AND JOIN D-1923 PROCEED STRAIGHT UNTIL YOU REACH A DEAD END ROAD AND MAKE A U-TURN PROCEED ON THE SAME ROUTE AND TURN RIGHT JOIN P-475 PROCEED STRAIGHT, TURN LEFT AND JOIN P-453 PROCEED STRAIGHT UP TO HLUHLUWE TAXI RANK AND RETURN BACK TO HLABISA TAXI RANK ON THE SAME ROUTE WHILE PICKING AND DROPPING PASSENGERS ALONG THE WAY
- 12.9 FROM HLABISA TAXI RANK TURN LEFT ONTO R618 PROCEED STRAIGHT PASS NONGOMA STILL ONTO R618 PROCEED STRAIGHT THEN TURN LEFT ONTO R-69 PROCEED STRAIGHT PASS VRYHEID, TURN RIGHT ONTO R-33 AT BLOOD RIVER THEN TURN RIGHT ONTO R-34 PROCEED STRAIGHT PASS UTRECHT AND NEWCASTLE (NO PICK AND DROP WILL BE MADE). AT NEWCASTLE TURN RIGHT ONTO N11 PROCEED STRAIGHT ONTO VOLKRUST (REFESHMENT POINT) NO PICK UP. THEN TURN RIGHT ONTO R-25 PROCEED STRAIGHT TO STANDERTON, HEIDENBURG AND BALFOUR (DROP CAN BE MADE) NO PICK UPS AND PROCEED STRAIGHT, THEN RIGHT ONTO N3 PROCEED STRAIGHT TO JOHANNESBURG AND PASS BOKSBURG, VOSLORUS DROP CAN BE MADE AND THEN TURN LEFT ONTO M2 PROCEED STRAIGHT ALONG M2, THEN TURN LEFT ONTO RISSIK STREET ONTO WOLMARANS STREET, THEN TURN ONTO WANDERERS STREET PROCEED STRAIGHT AND ENTER PARK CITY MAIN TAXI RANK OFF LOAD AND RETURN BACK USING THE SAME ROUTE.
- 12.10 FROM HLABISA TAXI RANK TURN RIGHT ONTO R-618 PROCEED STRAIGHT, TURN RIGHT BEFORE HIGHWAY BRIDGE JOIN N2 PROCEED STRAIGHT PASS PONGOLA AND PROCEED STRAIGHT PASS PIET RETIEF PROCEED STRAIGHT ERMELO, BETHAL, TRICHARDT, KINNROSS JOIN N2 AND LEANDRA, PROCEED STRAIGHT THEN TURN RIGHT AT GOLF SPORT ON TO N17 PASS SPRINGS PROCEED STRAIGHT, TURN RIGHT ON TO N3 PROCEED STRAIGHT, THEN TURN LEFT ON TO ROCKEY STREET PROCEED STRAIGHT, TURN RIGHT ON TO HARRISON STREET PROCEED STRAIGHT THEN TURN LEFT ON TO DEVILLIERS STREET PROCEED STRAIGHT THEN TURN LEFT ON TO WANDERERS STREET PROCEED STRAIGHT AND ENTER PARK CITY MAIN TAXI RANK, OFF LOAD AND LOAD, RETURN BACK USING THE SAME ROUTE



LGKZNG13-2017-JUL

**REGION: ALL** 

1) Application Number: APP0085338

 Applicant: PT MPANZA ID NO. 7404185411086

Association: UPPER HLABISA TAXI OWNERS

**ASSOCIATION** 

5) Existing Licence Holder: NOT APPLICABLE

**ID NO.** NOT APPLICABLE

2) Gazette Number: LGKZNG13-2017-JUL

4) Applicant Address: P. O. BOX 54 HLABISA 3937

6) Existing Licence Holder Address:

NOT APPLICABLE

7) Type of application: ADD AUTHORISATIONS/ROUTES

9) Vehicle Type: MINIBUS

8) Operating Licence Number:

LGKZN0603000286

**10)** 1 X 13 (SEATED) + 0 (STANDING)

11) Region: UMKHANYAKUDE

- 12.1 FROM HLABISA TAXI RANK TURN RIGHT ON TO R-618 PROCEED STRAIGHT, THEN TURN RIGHT ONTO L-706, PROCEED STRAIGHT UNTIL YOU REACH A DEAD END THEN RETURN ONTO R-618 THEN RIGHT AND PROCEED STRAIGHT, TURN LEFT ONTO D-2460 AND PROCEED STRAIGHT UNTIL YOU REACH A DEAD END AND MAKE A U TURN BACK TO R-618 THEN TURN RIGHT TO HLABISA TAXI RANK ON THE SAME ROUTE WHILE PICKING AND DROPPING PASSENGERS ALONG THE WAY.
- FROM HLABISA TAXI RANK TURN RIGHT ON TO R-618 PROCEED STRAIGHT, THEN TURN RIGHT ON THE CIRCLE, SHORT LEFT TURN ONTO P-451 PROCEED STRAIGHT, TURN RIGHT ONTO D-1905 PROCEED STRAIGHT, TURN RIGHT ONTO L-1326, PROCEED STRAIGHT UNTIL YOU REACH A DEAD END ROAD AND MAKE A U TURN PROCEED STRAIGHT TO HLABISA TAXI RANK ONTO THE SAME ROUTE AND PICKING AND DROPPING PASSENGERS ALONG THE WAY.
- 12.3 FROM HLABISA TAXI RANK TURN LEFT ON TO R-618 PROCEED STRAIGHT THEN TURN RIGHT ON THE CIRCLE SHORT LEFT TURN ON TO P-451 PROCEED STRAIGHT TURN RIGHT ONTO D-1905 PROCEED STRAIGHT AND TURN RIGHT ONTO L-1729 PROCEED STRAIGHT AND TURN LEFT ON TO L-1993 PROCEED STRAIGHT URN RIGHT UPTIL YOU REACH A DEAD END ROAD AND MAKE A U-TURN PROCEED ON THE SAME ROUTE AND TURN LEFT ON TO D-1905 PROCEED STRAIGHT, TURN RIGHT AND JOIN D-1923 PROCEED STRAIGHT UNTIL YOU REACH A DEAD END ROAD AND MAKE A U-TURN PROCEED ON THE SAME ROUTE AND TURN RIGHT JOIN P-475 PROCEED STRAIGHT, TURN LEFT AND JOIN P-453 PROCEED STRAIGHT UP TO HLUHLUWE TAXI RANK AND RETURN BACK TO HLABISA TAXI RANK ON THE SAME ROUTE WHILE PICKING AND DROPPING PASSENGERS ALONG THE WAY
- 12.4 FROM HLABISA TAXI RANK TURN LEFT ONTO R618 PROCEED STRAIGHT PASS NONGOMA STILL ONTO R618 PROCEED STRAIGHT THEN TURN LEFT ONTO R-69 PROCEED STRAIGHT PASS VRYHEID, TURN RIGHT ONTO R-33 AT BLOOD RIVER THEN TURN RIGHT ONTO R-34 PROCEED STRAIGHT PASS UTRECHT AND NEWCASTLE (NO PICK AND DROP WILL BE MADE). AT NEWCASTLE TURN RIGHT ONTO N11 PROCEED STRAIGHT ONTO VOLKRUST (REFESHMENT POINT) NO PICK UP. THEN TURN RIGHT ONTO R-25 PROCEED STRAIGHT TO STANDERTON, HEIDENBURG AND BALFOUR (DROP CAN BE MADE) NO PICK UPS AND PROCEED STRAIGHT, THEN RIGHT ONTO N3 PROCEED STRAIGHT TO JOHANNESBURG AND PASS BOKSBURG, VOSLORUS DROP CAN BE MADE AND THEN TURN LEFT ONTO M2 PROCEED STRAIGHT ALONG M2, THEN TURN LEFT ONTO RISSIK STREET ONTO WOLMARANS STREET, THEN TURN ONTO WANDERERS STREET PROCEED STRAIGHT AND ENTER PARK CITY MAIN TAXI RANK OFF LOAD AND RETURN BACK USING THE SAME ROUTE.
- 12.5 FROM HLABISA TAXI RANK TURN RIGHT ONTO R-618 PROCEED STRAIGHT, TURN RIGHT BEFORE HIGHWAY BRIDGE JOIN N2 PROCEED STRAIGHT PASS PONGOLA AND PROCEED STRAIGHT PASS PIET RETIEF PROCEED STRAIGHT ERMELO, BETHAL, TRICHARDT, KINNROSS JOIN N2 AND LEANDRA, PROCEED STRAIGHT THEN TURN RIGHT AT GOLF SPORT ON TO N17 PASS SPRINGS PROCEED STRAIGHT, TURN RIGHT ON TO N3 PROCEED STRAIGHT, THEN TURN LEFT ON TO ROCKEY STREET PROCEED STRAIGHT, TURN RIGHT ON TO HARRISON STREET PROCEED STRAIGHT THEN TURN LEFT ON TO WANDERERS STREET PROCEED STRAIGHT AND ENTER PARK CITY MAIN TAXI RANK, OFF LOAD AND LOAD, RETURN BACK USING THE SAME ROUTE
- 12.6 FROM HLABISA TAXI RANK TURN RIGHT ON TO R-618 PROCEED STRAIGHT AND TURN RIGHT ON TO P-735, PROCEED STRAIGHT AND TURN RIGHT ON TO L-1742 PROCEED STRAIGHT UNTIL YOU REACH A DEAD END THEN MAKE A U-TURN AND THEN RETURN BACK TO P-735 THEN TURN RIGHT AND PROCEED STRAIGHT ONTO P-735 TURN RIGHT ONTO L-104 AND PROCEED STRAIGHT UNTIL YOU REACH A DEAD END AND MAKE A U-TURN AND RETURN TO P-735 THEN TURN RIGHT PROCEED STRAIGHT UNTIL YOU REACH L-1124 THEN MAKE A U-TURN AND RETURN TO HLABISA TAXI RANK ON THE SAME ROUTE WHILE PICKING AND DROPPING PASSENGERS ALONG THE WAY.



LGKZNG13-2017-JUL

**REGION: ALL** 

- 12.7 FROM HLABISA TAXI RANK TURN RIGHT ON TO R-618, PROCEED STRAIGHT AND TURN RIGHT ON TO D2055 PROCEED STRAIGHT AND TURN RIGHT ON TO L-1752, PROCEED STRAIGHT UNTIL YOU REACH A
  DEAD END, THEN MAKE A U TURN, PROCEED STRAIGHT AND TURN RIGHT ON TO D-2055 PROCEED
  STRAIGHT AND TURN RIGHT ONTO L-2373 PROCEED STRAIGHT AND TURN RIGHT ONTO L2373
  PROCEED STRAIGHT UNTIL YOU REACH A DEAD END AND THEN MAKE A U TURN THEN GO BACK ON
  THE SAME ROUTE BACK TO HLABISA TAXI RANK. WHILE PICKING UP AND DROPPING OFF
  PASSENGERS ALONG THE WAY.
- 12.8 FROM HLABISA TAXI RANK TURN RIGHT ON TO R-618 PROCEED STRAIGHT UNTIL YOU REACH BUXEDEN ON THE ROAD YOU PICKING AND DROPPING AND THEN YOU MAKE A U TURN AT BUXEDEN TO GO BACK TO HLABISA TAXI RANK ON HE SAME ROUTE PICKING AND DROPPING ALONG THE WAY.
- 12.9 HLABISA TO HLAMBANYATHI

FROM HLABISA TAXI RANK TURN RIGHT ONTO R618 PROCEED STRAIGHT AND TURN RIGHT ONTO P735 PROCEED STRAIGHT AND TURN RIGHT ONTO L1742 PROCEED STRAIGHT UNTIL YOU REACH A DEAD END THEN MAKE A U TURN AND THEN RETURN BACK TO P735, THEN TURN RIGHT AND PROCEED STRAIGHT ONTO P735 TURN RIGHT ONTO L-104 AND PROCEED STRAIGHT UNTIL YOU REACH A DEAD END AND MAKE A U TURN AND RETURN TO P-735 THEN RIGHT PROCEED STRAIGHT UNTIL YOU REACH L-1124 THEN MAKE A U TURN AND RETURN TO HLABISA TAXI RANK. WHILE PICKING UP AND IDROPPING OFF PASSENGERS ALONG THE WAY.

12.10 HLABISA TO MGANGATHO

FROM HLABISA TAXI RANK TURN RIGHT ON TO R618 PROCEED STRAIGHT AND TURN RIGHT ON TO P735 PROCEED STRAIGHT AND TURN RIGHT ONTO L1752 PROCEED STRAIGHT UNTIL YOU REACH A DEAD END THEN MAKE A U TURN PROCEED STRAIGHT AND TURN RIGHT ON TO D-2055 PROCEED STRAIGHT AND TURN RIGHT ON TO L2373 PROCEED STRAIGHT AND TURN RIGHT ON TO L2373 PROCEED UNTIL YOU REACH A DEAD END AND MAKE A U TURN THEN GO BACK ON THE SAME ROUTE BACK TO HLABISA TAXI RANK WHILE PICKING UP AND DROPING OFF PASSENGERS.



LGKZNG13-2017-JUL REGION: ALL

1) Application Number: APP0085370

Applicant: T MAHLABA
 ID NO. 7708245453080

Association: UPPER HLABISA TAXI OWNERS

**ASSOCIATION** 

5) Existing Licence Holder: NOT APPLICABLE

**ID NO.** NOT APPLICABLE

2) Gazette Number: LGKZNG13-2017-JUL

4) Applicant Address: P O BOX 5005 HLABISA 3937

6) Existing Licence Holder Address:

NOT APPLICABLE

7) Type of application: ADD AUTHORISATIONS/ROUTES

9) Vehicle Type: MINIBUS

8) Operating Licence Number: LGKZN0603000252

**10)** 1 X 15 (SEATED) + 0 (STANDING)

11) Region: UMKHANYAKUDE

- 12.1 FROM HLABISA TAXI RANK TURN RIGHT ON TO R-618, PROCEED STRAIGHT AND TURN RIGHT ON TO D2055 PROCEED STRAIGHT AND TURN RIGHT ON TO L-1752, PROCEED STRAIGHT UNTIL YOU REACH A
  DEAD END, THEN MAKE A U TURN, PROCEED STRAIGHT AND TURN RIGHT ON TO D-2055 PROCEED
  STRAIGHT AND TURN RIGHT ONTO L-2373 PROCEED STRAIGHT AND TURN RIGHT ONTO L2373
  PROCEED STRAIGHT UNTIL YOU REACH A DEAD END AND THEN MAKE A U TURN THEN GO BACK ON
  THE SAME ROUTE BACK TO HLABISA TAXI RANK. WHILE PICKING UP AND DROPPING OFF
  PASSENGERS ALONG THE WAY.
- 12.2 FROM HLABISA TAXI RANK TURN RIGHT ON TO R-618 PROCEED STRAIGHT UNTIL YOU REACH BUXEDEN ON THE ROAD YOU PICKING AND DROPPING AND THEN YOU MAKE A U TURN AT BUXEDEN TO GO BACK TO HLABISA TAXI RANK ON HE SAME ROUTE PICKING AND DROPPING ALONG THE WAY.
- 12.3 FROM HLABISA TAXI RANK TURN RIGHT ON TO R-618 PROCEED STRAIGHT, THEN TURN RIGHT ONTO L-706, PROCEED STRAIGHT UNTIL YOU REACH A DEAD END THEN RETURN ONTO R-618 THEN RIGHT AND PROCEED STRAIGHT, TURN LEFT ONTO D-2460 AND PROCEED STRAIGHT UNTIL YOU REACH A DEAD END AND MAKE A U TURN BACK TO R-618 THEN TURN RIGHT TO HLABISA TAXI RANK ON THE SAME ROUTE WHILE PICKING AND DROPPING PASSENGERS ALONG THE WAY.
- 12.4 FROM HLABISA TAXI RANK TURN RIGHT ON TO R-618 PROCEED STRAIGHT, THEN TURN RIGHT ON THE CIRCLE, SHORT LEFT TURN ONTO P-451 PROCEED STRAIGHT, TURN RIGHT ONTO D-1905 PROCEED STRAIGHT, TURN RIGHT ONTO L-1326, PROCEED STRAIGHT UNTIL YOU REACH A DEAD END ROAD AND MAKE A U TURN PROCEED STRAIGHT TO HLABISA TAXI RANK ONTO THE SAME ROUTE AND PICKING AND DROPPING PASSENGERS ALONG THE WAY.
- FROM HLABISA TAXI RANK TURN LEFT ON TO R-618 PROCEED STRAIGHT THEN TURN RIGHT ON THE CIRCLE SHORT LEFT TURN ON TO P-451 PROCEED STRAIGHT TURN RIGHT ONTO D-1905 PROCEED STRAIGHT AND TURN RIGHT ONTO L-1729 PROCEED STRAIGHT AND TURN LEFT ON TO L-1993 PROCEED STRAIGHT UNTIL YOU REACH A DEAD END ROAD AND MAKE A U-TURN PROCEED ON THE SAME ROUTE AND TURN LEFT ON TO D-1905 PROCEED STRAIGHT, TURN RIGHT AND JOIN D-1923 PROCEED STRAIGHT UNTIL YOU REACH A DEAD END ROAD AND MAKE A U-TURN PROCEED ON THE SAME ROUTE AND TURN RIGHT JOIN P-475 PROCEED STRAIGHT, TURN LEFT AND JOIN P-453 PROCEED STRAIGHT UP TO HLUHLUWE TAXI RANK AND RETURN BACK TO HLABISA TAXI RANK ON THE SAME ROUTE WHILE PICKING AND DROPPING PASSENGERS ALONG THE WAY
- 12.6 FROM HLABISA TAXI RANK TURN LEFT ONTO R618 PROCEED STRAIGHT PASS NONGOMA STILL ONTO R618 PROCEED STRAIGHT THEN TURN LEFT ONTO R-69 PROCEED STRAIGHT PASS VRYHEID, TURN RIGHT ONTO R-33 AT BLOOD RIVER THEN TURN RIGHT ONTO R-34 PROCEED STRAIGHT PASS UTRECHT AND NEWCASTLE (NO PICK AND DROP WILL BE MADE). AT NEWCASTLE TURN RIGHT ONTO N11 PROCEED STRAIGHT ONTO VOLKRUST (REFESHMENT POINT) NO PICK UP. THEN TURN RIGHT ONTO R-25 PROCEED STRAIGHT TO STANDERTON, HEIDENBURG AND BALFOUR (DROP CAN BE MADE) NO PICK UPS AND PROCEED STRAIGHT, THEN RIGHT ONTO N3 PROCEED STRAIGHT TO JOHANNESBURG AND PASS BOKSBURG, VOSLORUS DROP CAN BE MADE AND THEN TURN LEFT ONTO M2 PROCEED STRAIGHT ALONG M2, THEN TURN LEFT ONTO RISSIK STREET ONTO WOLMARANS STREET, THEN TURN ONTO WANDERERS STREET PROCEED STRAIGHT AND ENTER PARK CITY MAIN TAXI RANK OFF LOAD AND RETURN BACK USING THE SAME ROUTE.



LGKZNG13-2017-JUL

**REGION: ALL** 

12.7 FROM HLABISA TAXI RANK TURN RIGHT ONTO R-618 PROCEED STRAIGHT, TURN RIGHT BEFORE HIGHWAY BRIDGE JOIN N2 PROCEED STRAIGHT PASS PONGOLA AND PROCEED STRAIGHT PASS PIET RETIEF PROCEED STRAIGHT ERMELO, BETHAL, TRICHARDT, KINNROSS JOIN N2 AND LEANDRA, PROCEED STRAIGHT THEN TURN RIGHT AT GOLF SPORT ON TO N17 PASS SPRINGS PROCEED STRAIGHT, TURN RIGHT ON TO N3 PROCEED STRAIGHT, THEN TURN LEFT ON TO ROCKEY STREET PROCEED STRAIGHT, TURN RIGHT ON TO HARRISON STREET PROCEED STRAIGHT THEN TURN LEFT ON TO DEVILLIERS STREET PROCEED STRAIGHT THEN TURN LEFT ON TO WANDERERS STREET PROCEED STRAIGHT AND ENTER PARK CITY MAIN TAXI RANK, OFF LOAD AND LOAD, RETURN BACK USING THE SAME ROUTE

12.8 FROM HLABISA TAXI RANK TURN RIGHT ON TO R-618 PROCEED STRAIGHT AND TURN RIGHT ON TO P-735, PROCEED STRAIGHT AND TURN RIGHT ON TO L-1742 PROCEED STRAIGHT UNTIL YOU REACH A DEAD END THEN MAKE A U-TURN AND THEN RETURN BACK TO P-735 THEN TURN RIGHT AND PROCEED STRAIGHT ONTO P-735 TURN RIGHT ONTO L-104 AND PROCEED STRAIGHT UNTIL YOU REACH A DEAD END AND MAKE A U-TURN AND RETURN TO P-735 THEN TURN RIGHT PROCEED STRAIGHT UNTIL YOU REACH L-1124 THEN MAKE A U-TURN AND RETURN TO HLABISA TAXI RANK ON THE SAME ROUTE WHILE PICKING AND DROPPING PASSENGERS ALONG THE WAY.

9)



**GAZETTE** 

LGKZNG13-2017-JUL

**REGION: ALL** 

**Application Number: APP0085529** 

3) Applicant: GM MANQELE **ID NO.** 4401065505089

Association: UPPER HLABISA TAXI OWNERS

**ASSOCIATION** 

5) Existing Licence Holder: NOT APPLICABLE

ID NO. NOT APPLICABLE

Gazette Number: LGKZNG13-2017-JUL 2)

4) Applicant Address: P O BOX 319 HLABISA KWA-ZULU NATAL 3937

**Existing Licence Holder Address:** 

NOT APPLICABLE

7) Type of application: ADD AUTHORISATIONS/ROUTES

8)

**Operating Licence Number:** LGKZN0603000225

1 X 15 (SEATED) + 0 (STANDING) 10)

Vehicle Type: MINIBUS 11) Region: UMKHANYAKUDE

- 12.1 FROM HLABISA TAXI RANK TURN RIGHT ON TO R-618, PROCEED STRAIGHT AND TURN RIGHT ON TO D-2055 PROCEED STRAIGHT AND TURN RIGHT ON TO L-1752, PROCEED STRAIGHT UNTIL YOU REACH A DEAD END, THEN MAKE A U TURN, PROCEED STRAIGHT AND TURN RIGHT ON TO D-2055 PROCEED STRAIGHT AND TURN RIGHT ONTO L-2373 PROCEED STRAIGHT AND TURN RIGHT ONTO L2373 PROCEED STRAIGHT UNTIL YOU REACH A DEAD END AND THEN MAKE A U TURN THEN GO BACK ON THE SAME ROUTE BACK TO HLABISA TAXI RANK. WHILE PICKING UP AND DROPPING OFF PASSENGERS ALONG THE WAY.
- 12.2 FROM HLABISA TAXI RANK TURN RIGHT ON TO R-618 PROCEED STRAIGHT UNTIL YOU REACH BUXEDEN ON THE ROAD YOU PICKING AND DROPPING AND THEN YOU MAKE A U TURN AT BUXEDEN TO GO BACK TO HLABISA TAXI RANK ON HE SAME ROUTE PICKING AND DROPPING ALONG THE WAY
- 12.3 FROM HLABISA TAXI RANK TURN RIGHT ON TO R-618 PROCEED STRAIGHT, THEN TURN RIGHT ON THE CIRCLE, SHORT LEFT TURN ONTO P-451 PROCEED STRAIGHT, TURN RIGHT ONTO D-1905 PROCEED STRAIGHT, TURN RIGHT ONTO L-1326, PROCEED STRAIGHT UNTIL YOU REACH A DEAD END ROAD AND MAKE A U TURN PROCEED STRAIGHT TO HLABISA TAXI RANK ONTO THE SAME ROUTE AND PICKING AND DROPPING PASSENGERS ALONG THE WAY.
- 12.4 FROM HLABISA TAXI RANK TURN LEFT ON TO R-618 PROCEED STRAIGHT THEN TURN RIGHT ON THE CIRCLE SHORT LEFT TURN ON TO P-451 PROCEED STRAIGHT TURN RIGHT ONTO D-1905 PROCEED STRAIGHT AND TURN RIGHT ONTO L-1729 PROCEED STRAIGHT AND TURN LEFT ON TO L-1993 PROCEED STRAIGHT UNTIL YOU REACH A DEAD END ROAD AND MAKE A U-TURN PROCEED ON THE SAME ROUTE AND TURN LEFT ON TO D-1905 PROCEED STRAIGHT, TURN RIGHT AND JOIN D-1923 PROCEED STRAIGHT UNTIL YOU REACH A DEAD END ROAD AND MAKE A U-TURN PROCEED ON THE SAME ROUTE AND TURN RIGHT JOIN P-475 PROCEED STRAIGHT, TURN LEFT AND JOIN P-453 PROCEED STRAIGHT UP TO HLUHLUWE TAXI RANK AND RETURN BACK TO HLABISA TAXI RANK ON THE SAME ROUTE WHILE PICKING AND DROPPING PASSENGERS ALONG THE WAY
- 12.5 FROM HLABISA TAXI RANK TURN LEFT ONTO R618 PROCEED STRAIGHT PASS NONGOMA STILL ONTO R618 PROCEED STRAIGHT THEN TURN LEFT ONTO R-69 PROCEED STRAIGHT PASS VRYHEID, TURN RIGHT ONTO R-33 AT BLOOD RIVER THEN TURN RIGHT ONTO R-34 PROCEED STRAIGHT PASS UTRECHT AND NEWCASTLE (NO PICK AND DROP WILL BE MADE). AT NEWCASTLE TURN RIGHT ONTO N11 PROCEED STRAIGHT ONTO VOLKRUST (REFESHMENT POINT) NO PICK UP. THEN TURN RIGHT ONTO R-25 PROCEED STRAIGHT TO STANDÈRTON, HEIDENBURG AND BALFOUR (DROP CAN BE MADE) NO PICK UPS AND PROCEED STRAIGHT, THEN RIGHT ONTO N3 PROCEED STRAIGHT TO JOHANNESBURG AND PASS BOKSBURG, VOSLORUS DROP CAN BE MADE AND THEN TURN LEFT ONTO M2 PROCEED STRAIGHT ALONG M2, THEN TURN LEFT ONTO RISSIK STREET ONTO WOLMARANS STREET, THEN TURN ONTO WANDERERS STREET PROCEED STRAIGHT AND ENTER PARK CITY MAIN TAXI RANK OFF LOAD AND RETURN BACK USING THE SAME ROUTE.
- 12.6 FROM HLABISA TAXI RANK TURN RIGHT ONTO R-618 PROCEED STRAIGHT, TURN RIGHT BEFORE HIGHWAY BRIDGE JOIN N2 PROCEED STRAIGHT PASS PONGOLA AND PROCEED STRAIGHT PASS PIET RETIEF PROCEED STRAIGHT ERMELO, BETHAL, TRICHARDT, KINNROSS JOIN N2 AND LEANDRA, PROCEED STRAIGHT THEN TURN RIGHT AT GOLF SPORT ON TO N17 PASS SPRINGS PROCEED STRAIGHT, TURN RIGHT ON TO N3 PROCEED STRAIGHT, THEN TURN LEFT ON TO ROCKEY STREET PROCEED STRAIGHT, TURN RIGHT ON TO HARRISON STREET PROCEED STRAIGHT THEN TURN LEFT ON TO DEVILLIERS STREET PROCEED STRAIGHT THEN TURN LEFT ON TO WANDERERS STREET PROCEED STRAIGHT AND ENTER PARK CITY MAIN TAXI RANK, OFF LOAD AND LOAD, RETURN BACK USING THE SAME ROUTE



LGKZNG13-2017-JUL

**REGION: ALL** 

12.7 FROM HLABISA TAXI RANK TURN RIGHT ON TO R-618 PROCEED STRAIGHT AND TURN RIGHT ON TO P-735, PROCEED STRAIGHT AND TURN RIGHT ON TO L-1742 PROCEED STRAIGHT UNTIL YOU REACH A DEAD END THEN MAKE A U-TURN AND THEN RETURN BACK TO P-735 THEN TURN RIGHT AND PROCEED STRAIGHT ONTO P-735 TURN RIGHT ONTO L-104 AND PROCEED STRAIGHT UNTIL YOU REACH A DEAD END AND MAKE A U-TURN AND RETURN TO P-735 THEN TURN RIGHT PROCEED STRAIGHT UNTIL YOU REACH L-1124 THEN MAKE A U-TURN AND RETURN TO HLABISA TAXI RANK ON THE SAME ROUTE WHILE PICKING AND DROPPING PASSENGERS ALONG THE WAY.

12.8 HLABISA TO HLAMBANYATHI

FROM HLABISA TAXI RANK TURN RIGHT ONTO R618 PROCEED STRAIGHT AND TURN RIGHT ONTO P735 PROCEED STRAIGHT AND TURN RIGHT ONTO L1742 PROCEED STRAIGHT UNTIL YOU REACH A DEAD END THEN MAKE A U TURN AND THEN RETURN BACK TO P735, THEN TURN RIGHT AND PROCEED STRAIGHT ONTO P735 TURN RIGHT ONTO L-104 AND PROCEED STRAIGHT UNTIL YOU REACH A DEAD END AND MAKE A U TURN AND RETURN TO P-735 THEN RIGHT PROCEED STRAIGHT UNTIL YOU REACH L-1124 THEN MAKE A U TURN AND RETURN TO HLABISA TAXI RANK. WHILE PICKING UP AND DROPPING OFF PASSENGERS ALONG THE WAY.



LGKZNG13-2017-JUL

**REGION: ALL** 

Application Number: APP0085831

3) **Applicant:** V MTSHALI **ID NO.** 6403310535083

Association: UPPER HLABISA TAXI OWNERS

ASSOCIATION

Existing Licence Holder: NOT APPLICABLE

**ID NO. NOT APPLICABLE** 

Gazette Number: LGKZNG13-2017-JUL 2)

4) Applicant Address: PO BOX 659 **HLABISA** 3937

6) **Existing Licence Holder Address:** 

NOT APPLICABLE

Type of application: ADD AUTHORISATIONS/ROUTES

9) Vehicle Type: MINIBUS **Operating Licence Number:** LGKZN0603000141

10) 1 X 14 (SEATED) + 0 (STANDING)

11) Region: UMKHANYAKUDE

- FROM HLABISA TAXI RANK TURN RIGHT ON TO R-618, PROCEED STRAIGHT AND TURN RIGHT ON TO D-12.1 2055 PROCEED STRAIGHT AND TURN RIGHT ON TO L-1752, PROCEED STRAIGHT UNTIL YOU REACH A DEAD END, THEN MAKE A U TURN, PROCEED STRAIGHT AND TURN RIGHT ON TO D-2055 PROCEED STRAIGHT AND TURN RIGHT ONTO L-2373 PROCEED STRAIGHT AND TURN RIGHT ONTO L2373 PROCEED STRAIGHT UNTIL YOU REACH A DEAD END AND THEN MAKE A U TURN THEN GO BACK ON THE SAME ROUTE BACK TO HLABISA TAXI RANK. WHILE PICKING UP AND DROPPING OFF PASSENGERS ALONG THE WAY.
- 12.2 FROM HLABISA TAXI RANK TURN RIGHT ON TO R-618 PROCEED STRAIGHT UNTIL YOU REACH BUXEDEN ON THE ROAD YOU PICKING AND DROPPING AND THEN YOU MAKE A U TURN AT BUXEDEN TO GO BACK TO HLABISA TAXI RANK ON HE SAME ROUTE PICKING AND DROPPING ALONG THE WAY.
- 12.3 FROM HLABISA TAXI RANK TURN RIGHT ON TO R-618 PROCEED STRAIGHT, THEN TURN RIGHT ONTO L-706, PROCEED STRAIGHT UNTIL YOU REACH A DEAD END THEN RETURN ONTO R-618 THEN RIGHT AND PROCEED STRAIGHT, TURN LEFT ONTO D-2460 AND PROCEED STRAIGHT UNTIL YOU REACH A DEAD END AND MAKE A U TURN BACK TO R-618 THEN TURN RIGHT TO HLABISA TAXI RANK ON THE SAME ROUTE WHILE PICKING AND DROPPING PASSENGERS ALONG THE WAY
- 12.4 FROM HLABISA TAXI RANK TURN RIGHT ON TO R-618 PROCEED STRAIGHT, THEN TURN RIGHT ON THE CIRCLE, SHORT LEFT TURN ONTO P-451 PROCEED STRAIGHT, TURN RIGHT ONTO D-1905 PROCEED STRAIGHT, TURN RIGHT ONTO L-1326, PROCEED STRAIGHT UNTIL YOU REACH A DEAD END ROAD AND MAKE A U TURN PROCEED STRAIGHT TO HLABISA TAXI RANK ONTO THE SAME ROUTE AND PICKING AND DROPPING PASSENGERS ALONG THE WAY.
- 12.5 FROM HLABISA TAXI RANK TURN LEFT ON TO R-618 PROCEED STRAIGHT THEN TURN RIGHT ON THE CIRCLE SHORT LEFT TURN ON TO P-451 PROCEED STRAIGHT TURN RIGHT ONTO D-1905 PROCEED STRAIGHT AND TURN RIGHT ONTO L-1729 PROCEED STRAIGHT AND TURN LEFT ON TO L-1993 PROCEED STRAIGHT UNTIL YOU REACH A DEAD END ROAD AND MAKE A U-TURN PROCEED ON THE SAME ROUTE AND TURN LEFT ON TO D-1905 PROCEED STRAIGHT, TURN RIGHT AND JOIN D-1923 PROCEED STRAIGHT UNTIL YOU REACH A DEAD END ROAD AND MAKE A U-TURN PROCEED ON THE SAME ROUTE AND TURN RIGHT JOIN P-475 PROCEED STRAIGHT, TURN LEFT AND JOIN P-453 PROCEED STRAIGHT UP TO HLUHLUWE TAXI RANK AND RETURN BACK TO HLABISA TAXI RANK ON THE SAME ROUTE WHILE PICKING AND DROPPING PASSENGERS ALONG THE WAY
- 12.6 FROM HLABISA TAXI RANK TURN LEFT ONTO R618 PROCEED STRAIGHT PASS NONGOMA STILL ONTO R618 PROCEED STRAIGHT THEN TURN LEFT ONTO R-69 PROCEED STRAIGHT PASS VRYHEID, TURN RIGHT ONTO R-33 AT BLOOD RIVER THEN TURN RIGHT ONTO R-34 PROCEED STRAIGHT PASS UTRECHT AND NEWCASTLE (NO PICK AND DROP WILL BE MADE). AT NEWCASTLE TURN RIGHT ONTO N11 PROCEED STRAIGHT ONTO VOLKRUST (REFESHMENT POINT) NO PICK UP. THEN TURN RIGHT ONTO R-25 PROCEED STRAIGHT TO STANDÈRTON, HEIDENBURG AND BALFOUR (DROP CAN BE MADE) NO PICK UPS AND PROCEED STRAIGHT, THEN RIGHT ONTO N3 PROCEED STRAIGHT TO JOHANNESBURG AND PASS BOKSBURG, VOSLORUS DROP CAN BE MADE AND THEN TURN LEFT ONTO M2 PROCEED STRAIGHT ALONG M2, THEN TURN LEFT ONTO RISSIK STREET ONTO WOLMARANS STREET, THEN TURN ONTO WANDERERS STREET PROCEED STRAIGHT AND ENTER PARK CITY MAIN TAXI RANK OFF LOAD AND RETURN BACK USING THE SAME ROUTE.



LGKZNG13-2017-JUL

**REGION: ALL** 

12.7 FROM HLABISA TAXI RANK TURN RIGHT ONTO R-618 PROCEED STRAIGHT, TURN RIGHT BEFORE HIGHWAY BRIDGE JOIN N2 PROCEED STRAIGHT PASS PONGOLA AND PROCEED STRAIGHT PASS PIET RETIEF PROCEED STRAIGHT ERMELO, BETHAL, TRICHARDT, KINNROSS JOIN N2 AND LEANDRA, PROCEED STRAIGHT THEN TURN RIGHT AT GOLF SPORT ON TO N17 PASS SPRINGS PROCEED STRAIGHT, TURN RIGHT ON TO N3 PROCEED STRAIGHT, THEN TURN LEFT ON TO ROCKEY STREET PROCEED STRAIGHT, TURN RIGHT ON TO HARRISON STREET PROCEED STRAIGHT THEN TURN LEFT ON TO DEVILLIERS STREET PROCEED STRAIGHT THEN TURN LEFT ON TO WANDERERS STREET PROCEED STRAIGHT AND ENTER PARK CITY MAIN TAXI RANK, OFF LOAD AND LOAD, RETURN BACK USING THE SAME ROUTE

12.8 FROM HLABISA TAXI RANK TURN RIGHT ON TO R-618 PROCEED STRAIGHT AND TURN RIGHT ON TO P-735, PROCEED STRAIGHT AND TURN RIGHT ON TO L-1742 PROCEED STRAIGHT UNTIL YOU REACH A DEAD END THEN MAKE A U-TURN AND THEN RETURN BACK TO P-735 THEN TURN RIGHT AND PROCEED STRAIGHT ONTO P-735 TURN RIGHT ONTO L-104 AND PROCEED STRAIGHT UNTIL YOU REACH A DEAD END AND MAKE A U-TURN AND RETURN TO P-735 THEN TURN RIGHT PROCEED STRAIGHT UNTIL YOU REACH L-1124 THEN MAKE A U-TURN AND RETURN TO HLABISA TAXI RANK ON THE SAME ROUTE WHILE PICKING AND DROPPING PASSENGERS ALONG THE WAY.



LGKZNG13-2017-JUL

**REGION: ALL** 

Application Number: APP0085991

3) Applicant: NM XABA ID NO. 6711200619084

Association: UPPER HLABISA TAXI OWNERS

ASSOCIATION

Existing Licence Holder: NOT APPLICABLE

**ID NO. NOT APPLICABLE** 

Gazette Number: LGKZNG13-2017-JUL 2)

4) Applicant Address: PO BOX 95 **HLABISA** 3937

6) **Existing Licence Holder Address:** 

NOT APPLICABLE

Type of application: ADD AUTHORISATIONS/ROUTES

9) Vehicle Type: MINIBUS **Operating Licence Number:** LGKZN0603000046

10) 1 X 15 (SEATED) + 0 (STANDING)

11) Region: UMKHANYAKUDE

- FROM HLABISA TAXI RANK TURN RIGHT ON TO R-618, PROCEED STRAIGHT AND TURN RIGHT ON TO D-12.1 2055 PROCEED STRAIGHT AND TURN RIGHT ON TO L-1752, PROCEED STRAIGHT UNTIL YOU REACH A DEAD END, THEN MAKE A U TURN, PROCEED STRAIGHT AND TURN RIGHT ON TO D-2055 PROCEED STRAIGHT AND TURN RIGHT ONTO L-2373 PROCEED STRAIGHT AND TURN RIGHT ONTO L2373 PROCEED STRAIGHT UNTIL YOU REACH A DEAD END AND THEN MAKE A U TURN THEN GO BACK ON THE SAME ROUTE BACK TO HLABISA TAXI RANK. WHILE PICKING UP AND DROPPING OFF PASSENGERS ALONG THE WAY.
- 12.2 FROM HLABISA TAXI RANK TURN RIGHT ON TO R-618 PROCEED STRAIGHT UNTIL YOU REACH BUXEDEN ON THE ROAD YOU PICKING AND DROPPING AND THEN YOU MAKE A U TURN AT BUXEDEN TO GO BACK TO HLABISA TAXI RANK ON HE SAME ROUTE PICKING AND DROPPING ALONG THE WAY.
- 12.3 FROM HLABISA TAXI RANK TURN RIGHT ON TO R-618 PROCEED STRAIGHT, THEN TURN RIGHT ONTO L-706, PROCEED STRAIGHT UNTIL YOU REACH A DEAD END THEN RETURN ONTO R-618 THEN RIGHT AND PROCEED STRAIGHT, TURN LEFT ONTO D-2460 AND PROCEED STRAIGHT UNTIL YOU REACH A DEAD END AND MAKE A U TURN BACK TO R-618 THEN TURN RIGHT TO HLABISA TAXI RANK ON THE SAME ROUTE WHILE PICKING AND DROPPING PASSENGERS ALONG THE WAY
- 12.4 FROM HLABISA TAXI RANK TURN RIGHT ON TO R-618 PROCEED STRAIGHT, THEN TURN RIGHT ON THE CIRCLE, SHORT LEFT TURN ONTO P-451 PROCEED STRAIGHT, TURN RIGHT ONTO D-1905 PROCEED STRAIGHT, TURN RIGHT ONTO L-1326, PROCEED STRAIGHT UNTIL YOU REACH A DEAD END ROAD AND MAKE A U TURN PROCEED STRAIGHT TO HLABISA TAXI RANK ONTO THE SAME ROUTE AND PICKING AND DROPPING PASSENGERS ALONG THE WAY.
- 12.5 FROM HLABISA TAXI RANK TURN LEFT ON TO R-618 PROCEED STRAIGHT THEN TURN RIGHT ON THE CIRCLE SHORT LEFT TURN ON TO P-451 PROCEED STRAIGHT TURN RIGHT ONTO D-1905 PROCEED STRAIGHT AND TURN RIGHT ONTO L-1729 PROCEED STRAIGHT AND TURN LEFT ON TO L-1993 PROCEED STRAIGHT UNTIL YOU REACH A DEAD END ROAD AND MAKE A U-TURN PROCEED ON THE SAME ROUTE AND TURN LEFT ON TO D-1905 PROCEED STRAIGHT, TURN RIGHT AND JOIN D-1923 PROCEED STRAIGHT UNTIL YOU REACH A DEAD END ROAD AND MAKE A U-TURN PROCEED ON THE SAME ROUTE AND TURN RIGHT JOIN P-475 PROCEED STRAIGHT, TURN LEFT AND JOIN P-453 PROCEED STRAIGHT UP TO HLUHLUWE TAXI RANK AND RETURN BACK TO HLABISA TAXI RANK ON THE SAME ROUTE WHILE PICKING AND DROPPING PASSENGERS ALONG THE WAY
- 12.6 FROM HLABISA TAXI RANK TURN LEFT ONTO R618 PROCEED STRAIGHT PASS NONGOMA STILL ONTO R618 PROCEED STRAIGHT THEN TURN LEFT ONTO R-69 PROCEED STRAIGHT PASS VRYHEID, TURN RIGHT ONTO R-33 AT BLOOD RIVER THEN TURN RIGHT ONTO R-34 PROCEED STRAIGHT PASS UTRECHT AND NEWCASTLE (NO PICK AND DROP WILL BE MADE). AT NEWCASTLE TURN RIGHT ONTO N11 PROCEED STRAIGHT ONTO VOLKRUST (REFESHMENT POINT) NO PICK UP. THEN TURN RIGHT ONTO R-25 PROCEED STRAIGHT TO STANDÈRTON, HEIDENBURG AND BALFOUR (DROP CAN BE MADE) NO PICK UPS AND PROCEED STRAIGHT, THEN RIGHT ONTO N3 PROCEED STRAIGHT TO JOHANNESBURG AND PASS BOKSBURG, VOSLORUS DROP CAN BE MADE AND THEN TURN LEFT ONTO M2 PROCEED STRAIGHT ALONG M2, THEN TURN LEFT ONTO RISSIK STREET ONTO WOLMARANS STREET, THEN TURN ONTO WANDERERS STREET PROCEED STRAIGHT AND ENTER PARK CITY MAIN TAXI RANK OFF LOAD AND RETURN BACK USING THE SAME ROUTE.



LGKZNG13-2017-JUL

**REGION: ALL** 

- 12.7 FROM HLABISA TAXI RANK TURN RIGHT ONTO R-618 PROCEED STRAIGHT, TURN RIGHT BEFORE HIGHWAY BRIDGE JOIN N2 PROCEED STRAIGHT PASS PONGOLA AND PROCEED STRAIGHT PASS PIET RETIEF PROCEED STRAIGHT ERMELO, BETHAL, TRICHARDT, KINNROSS JOIN N2 AND LEANDRA, PROCEED STRAIGHT THEN TURN RIGHT AT GOLF SPORT ON TO N17 PASS SPRINGS PROCEED STRAIGHT, TURN RIGHT ON TO N3 PROCEED STRAIGHT, THEN TURN LEFT ON TO ROCKEY STREET PROCEED STRAIGHT, TURN RIGHT ON TO HARRISON STREET PROCEED STRAIGHT THEN TURN LEFT ON TO DEVILLIERS STREET PROCEED STRAIGHT THEN TURN LEFT ON TO WANDERERS STREET PROCEED STRAIGHT AND ENTER PARK CITY MAIN TAXI RANK, OFF LOAD AND LOAD, RETURN BACK USING THE SAME ROUTE
- 12.8 FROM HLABISA TAXI RANK TURN RIGHT ON TO R-618 PROCEED STRAIGHT AND TURN RIGHT ON TO P-735, PROCEED STRAIGHT AND TURN RIGHT ON TO L-1742 PROCEED STRAIGHT UNTIL YOU REACH A DEAD END THEN MAKE A U-TURN AND THEN RETURN BACK TO P-735 THEN TURN RIGHT AND PROCEED STRAIGHT ONTO P-735 TURN RIGHT ONTO L-104 AND PROCEED STRAIGHT UNTIL YOU REACH A DEAD END AND MAKE A U-TURN AND RETURN TO P-735 THEN TURN RIGHT PROCEED STRAIGHT UNTIL YOU REACH L-1124 THEN MAKE A U-TURN AND RETURN TO HLABISA TAXI RANK ON THE SAME ROUTE WHILE PICKING AND DROPPING PASSENGERS ALONG THE WAY.
- 12.9 HLABISA TO HLAMBANYATHI

FROM HLABISA TAXI RANK TURN RIGHT ONTO R618 PROCEED STRAIGHT AND TURN RIGHT ONTO P735 PROCEED STRAIGHT AND TURN RIGHT ONTO L1742 PROCEED STRAIGHT UNTIL YOU REACH A DEAD END THEN MAKE A U TURN AND THEN RETURN BACK TO P735, THEN TURN RIGHT AND PROCEED STRAIGHT ONTO P735 TURN RIGHT ONTO L-104 AND PROCEED STRAIGHT UNTIL YOU REACH A DEAD END AND MAKE A U TURN AND RETURN TO P-735 THEN RIGHT PROCEED STRAIGHT UNTIL YOU REACH L-1124 THEN MAKE A U TURN AND RETURN TO HLABISA TAXI RANK. WHILE PICKING UP AND DROPPING OFF PASSENGERS ALONG THE WAY.



LGKZNG13-2017-JUL

**REGION: ALL** 

1) Application Number: APP0086035

3) Applicant: MC CELE ID NO. 6803095692084

Association: UPPER HLABISA TAXI OWNERS

**ASSOCIATION** 

5) Existing Licence Holder: NOT APPLICABLE

**ID NO. NOT APPLICABLE** 

2) Gazette Number: LGKZNG13-2017-JUL

4) Applicant Address: P.O. BOX 659 HLABISA KWA-ZULU NATAL 3937

Existing Licence Holder Address:

NOT APPLICABLE

7) Type of application: ADD AUTHORISATIONS/ROUTES

, ., .,

9) Vehicle Type: MINIBUS

8) Operating Licence Number: LGKZN0603000213

**10)** 1 X 13 (SEATED) + 0 (STANDING)

11) Region: UMKHANYAKUDE

- 12.1 FROM HLABISA TAXI RANK TURN RIGHT ON TO R-618, PROCEED STRAIGHT AND TURN RIGHT ON TO D2055 PROCEED STRAIGHT AND TURN RIGHT ON TO L-1752, PROCEED STRAIGHT UNTIL YOU REACH A
  DEAD END, THEN MAKE A U TURN, PROCEED STRAIGHT AND TURN RIGHT ON TO D-2055 PROCEED
  STRAIGHT AND TURN RIGHT ONTO L-2373 PROCEED STRAIGHT AND TURN RIGHT ONTO L2373
  PROCEED STRAIGHT UNTIL YOU REACH A DEAD END AND THEN MAKE A U TURN THEN GO BACK ON
  THE SAME ROUTE BACK TO HLABISA TAXI RANK. WHILE PICKING UP AND DROPPING OFF
  PASSENGERS ALONG THE WAY.
- 12.2 FROM HLABISA TAXI RANK TURN RIGHT ON TO R-618 PROCEED STRAIGHT UNTIL YOU REACH BUXEDEN ON THE ROAD YOU PICKING AND DROPPING AND THEN YOU MAKE A U TURN AT BUXEDEN TO GO BACK TO HLABISA TAXI RANK ON HE SAME ROUTE PICKING AND DROPPING ALONG THE WAY.
- 12.3 FROM HLABISA TAXI RANK TURN RIGHT ON TO R-618 PROCEED STRAIGHT, THEN TURN RIGHT ONTO L-706, PROCEED STRAIGHT UNTIL YOU REACH A DEAD END THEN RETURN ONTO R-618 THEN RIGHT AND PROCEED STRAIGHT, TURN LEFT ONTO D-2460 AND PROCEED STRAIGHT UNTIL YOU REACH A DEAD END AND MAKE A U TURN BACK TO R-618 THEN TURN RIGHT TO HLABISA TAXI RANK ON THE SAME ROUTE WHILE PICKING AND DROPPING PASSENGERS ALONG THE WAY.
- 12.4 FROM HLABISA TAXI RANK TURN RIGHT ON TO R-618 PROCEED STRAIGHT, THEN TURN RIGHT ON THE CIRCLE, SHORT LEFT TURN ONTO P-451 PROCEED STRAIGHT, TURN RIGHT ONTO D-1905 PROCEED STRAIGHT, TURN RIGHT ONTO L-1326, PROCEED STRAIGHT UNTIL YOU REACH A DEAD END ROAD AND MAKE A U TURN PROCEED STRAIGHT TO HLABISA TAXI RANK ONTO THE SAME ROUTE AND PICKING AND DROPPING PASSENGERS ALONG THE WAY.
- FROM HLABISA TAXI RANK TURN LEFT ON TO R-618 PROCEED STRAIGHT THEN TURN RIGHT ON THE CIRCLE SHORT LEFT TURN ON TO P-451 PROCEED STRAIGHT TURN RIGHT ONTO D-1905 PROCEED STRAIGHT AND TURN RIGHT ONTO L-1729 PROCEED STRAIGHT AND TURN LEFT ON TO L-1993 PROCEED STRAIGHT UNTIL YOU REACH A DEAD END ROAD AND MAKE A U-TURN PROCEED ON THE SAME ROUTE AND TURN LEFT ON TO D-1905 PROCEED STRAIGHT, TURN RIGHT AND JOIN D-1923 PROCEED STRAIGHT UNTIL YOU REACH A DEAD END ROAD AND MAKE A U-TURN PROCEED ON THE SAME ROUTE AND TURN RIGHT JOIN P-475 PROCEED STRAIGHT, TURN LEFT AND JOIN P-453 PROCEED STRAIGHT UP TO HLUHLUWE TAXI RANK AND RETURN BACK TO HLABISA TAXI RANK ON THE SAME ROUTE WHILE PICKING AND DROPPING PASSENGERS ALONG THE WAY
- FROM HLABISA TAXI RANK TURN LEFT ONTO R618 PROCEED STRAIGHT PASS NONGOMA STILL ONTO R618 PROCEED STRAIGHT THEN TURN LEFT ONTO R-69 PROCEED STRAIGHT PASS VRYHEID, TURN RIGHT ONTO R-33 AT BLOOD RIVER THEN TURN RIGHT ONTO R-34 PROCEED STRAIGHT PASS UTRECHT AND NEWCASTLE (NO PICK AND DROP WILL BE MADE). AT NEWCASTLE TURN RIGHT ONTO N11 PROCEED STRAIGHT ONTO VOLKRUST (REFESHMENT POINT) NO PICK UP. THEN TURN RIGHT ONTO R-25 PROCEED STRAIGHT TO STANDERTON, HEIDENBURG AND BALFOUR (DROP CAN BE MADE) NO PICK UPS AND PROCEED STRAIGHT, THEN RIGHT ONTO N3 PROCEED STRAIGHT TO JOHANNESBURG AND PASS BOKSBURG, VOSLORUS DROP CAN BE MADE AND THEN TURN LEFT ONTO M2 PROCEED STRAIGHT ALONG M2, THEN TURN LEFT ONTO RISSIK STREET ONTO WOLMARANS STREET, THEN TURN ONTO WANDERERS STREET PROCEED STRAIGHT AND ENTER PARK CITY MAIN TAXI RANK OFF LOAD AND RETURN BACK USING THE SAME ROUTE.



LGKZNG13-2017-JUL

**REGION: ALL** 

- 12.7 FROM HLABISA TAXI RANK TURN RIGHT ONTO R-618 PROCEED STRAIGHT, TURN RIGHT BEFORE HIGHWAY BRIDGE JOIN N2 PROCEED STRAIGHT PASS PONGOLA AND PROCEED STRAIGHT PASS PIET RETIEF PROCEED STRAIGHT ERMELO, BETHAL, TRICHARDT, KINNROSS JOIN N2 AND LEANDRA, PROCEED STRAIGHT THEN TURN RIGHT AT GOLF SPORT ON TO N17 PASS SPRINGS PROCEED STRAIGHT, TURN RIGHT ON TO N3 PROCEED STRAIGHT, THEN TURN LEFT ON TO ROCKEY STREET PROCEED STRAIGHT, TURN RIGHT ON TO HARRISON STREET PROCEED STRAIGHT THEN TURN LEFT ON TO DEVILLIERS STREET PROCEED STRAIGHT THEN TURN LEFT ON TO WANDERERS STREET PROCEED STRAIGHT AND ENTER PARK CITY MAIN TAXI RANK, OFF LOAD AND LOAD, RETURN BACK USING THE SAME ROUTE
- 12.8 FROM HLABISA TAXI RANK TURN RIGHT ON TO R-618 PROCEED STRAIGHT AND TURN RIGHT ON TO P-735, PROCEED STRAIGHT AND TURN RIGHT ON TO L-1742 PROCEED STRAIGHT UNTIL YOU REACH A DEAD END THEN MAKE A U-TURN AND THEN RETURN BACK TO P-735 THEN TURN RIGHT AND PROCEED STRAIGHT ONTO P-735 TURN RIGHT ONTO L-104 AND PROCEED STRAIGHT UNTIL YOU REACH A DEAD END AND MAKE A U-TURN AND RETURN TO P-735 THEN TURN RIGHT PROCEED STRAIGHT UNTIL YOU REACH L-1124 THEN MAKE A U-TURN AND RETURN TO HLABISA TAXI RANK ON THE SAME ROUTE WHILE PICKING AND DROPPING PASSENGERS ALONG THE WAY.
- 12.9 HLABISA TO HLAMBANYATHI

FROM HLABISA TAXI RANK TURN RIGHT ONTO R618 PROCEED STRAIGHT AND TURN RIGHT ONTO P735 PROCEED STRAIGHT AND TURN RIGHT ONTO L1742 PROCEED STRAIGHT UNTIL YOU REACH A DEAD END THEN MAKE A U TURN AND THEN RETURN BACK TO P735, THEN TURN RIGHT AND PROCEED STRAIGHT ONTO P735 TURN RIGHT ONTO L-104 AND PROCEED STRAIGHT UNTIL YOU REACH A DEAD END AND MAKE A U TURN AND RETURN TO P-735 THEN RIGHT PROCEED STRAIGHT UNTIL YOU REACH L-1124 THEN MAKE A U TURN AND RETURN TO HLABISA TAXI RANK. WHILE PICKING UP AND DROPPING OFF PASSENGERS ALONG THE WAY.



LGKZNG13-2017-JUL

**REGION: ALL** 

1) Application Number: APP0086334

3) Applicant: DN XULU ID NO. 5608200890080

Association: UPPER HLABISA TAXI OWNERS

**ASSOCIATION** 

5) Existing Licence Holder: NOT APPLICABLE

**ID NO.** NOT APPLICABLE

2) Gazette Number: LGKZNG13-2017-JUL

4) Applicant Address: PO BOX 750 HLABISA 3937

6) Existing Licence Holder Address:

NOT APPLICABLE

7) Type of application: ADD AUTHORISATIONS/ROUTES

9) Vehicle Type: MINIBUS

8) Operating Licence Number:

LGKZN0603000331

**10)** 1 X 13 (SEATED) + 0 (STANDING)

11) Region: UMKHANYAKUDE

- 12.1 FROM HLABISA TAXI RANK TURN RIGHT ON TO R-618, PROCEED STRAIGHT AND TURN RIGHT ON TO D2055 PROCEED STRAIGHT AND TURN RIGHT ON TO L-1752, PROCEED STRAIGHT UNTIL YOU REACH A
  DEAD END, THEN MAKE A U TURN, PROCEED STRAIGHT AND TURN RIGHT ON TO D-2055 PROCEED
  STRAIGHT AND TURN RIGHT ONTO L-2373 PROCEED STRAIGHT AND TURN RIGHT ONTO L2373
  PROCEED STRAIGHT UNTIL YOU REACH A DEAD END AND THEN MAKE A U TURN THEN GO BACK ON
  THE SAME ROUTE BACK TO HLABISA TAXI RANK. WHILE PICKING UP AND DROPPING OFF
  PASSENGERS ALONG THE WAY.
- 12.2 FROM HLABISA TAXI RANK TURN RIGHT ON TO R-618 PROCEED STRAIGHT UNTIL YOU REACH BUXEDEN ON THE ROAD YOU PICKING AND DROPPING AND THEN YOU MAKE A U TURN AT BUXEDEN TO GO BACK TO HLABISA TAXI RANK ON HE SAME ROUTE PICKING AND DROPPING ALONG THE WAY.
- 12.3 FROM HLABISA TAXI RANK TURN RIGHT ON TO R-618 PROCEED STRAIGHT, THEN TURN RIGHT ONTO L-706, PROCEED STRAIGHT UNTIL YOU REACH A DEAD END THEN RETURN ONTO R-618 THEN RIGHT AND PROCEED STRAIGHT, TURN LEFT ONTO D-2460 AND PROCEED STRAIGHT UNTIL YOU REACH A DEAD END AND MAKE A U TURN BACK TO R-618 THEN TURN RIGHT TO HLABISA TAXI RANK ON THE SAME ROUTE WHILE PICKING AND DROPPING PASSENGERS ALONG THE WAY.
- FROM HLABISA TAXI RANK TURN LEFT ON TO R-618 PROCEED STRAIGHT THEN TURN RIGHT ON THE CIRCLE SHORT LEFT TURN ON TO P-451 PROCEED STRAIGHT TURN RIGHT ONTO D-1905 PROCEED STRAIGHT AND TURN RIGHT ONTO L-1729 PROCEED STRAIGHT AND TURN LEFT ON TO L-1993 PROCEED STRAIGHT UNTIL YOU REACH A DEAD END ROAD AND MAKE A U-TURN PROCEED ON THE SAME ROUTE AND TURN LEFT ON TO D-1905 PROCEED STRAIGHT, TURN RIGHT AND JOIN D-1923 PROCEED STRAIGHT UNTIL YOU REACH A DEAD END ROAD AND MAKE A U-TURN PROCEED ON THE SAME ROUTE AND TURN RIGHT JOIN P-475 PROCEED STRAIGHT, TURN LEFT AND JOIN P-453 PROCEED STRAIGHT UP TO HLUHLUWE TAXI RANK AND RETURN BACK TO HLABISA TAXI RANK ON THE SAME ROUTE WHILE PICKING AND DROPPING PASSENGERS ALONG THE WAY
- 12.5 FROM HLABISA TAXI RANK TURN LEFT ONTO R618 PROCEED STRAIGHT PASS NONGOMA STILL ONTO R618 PROCEED STRAIGHT THEN TURN LEFT ONTO R-69 PROCEED STRAIGHT PASS VRYHEID, TURN RIGHT ONTO R-33 AT BLOOD RIVER THEN TURN RIGHT ONTO R-34 PROCEED STRAIGHT PASS UTRECHT AND NEWCASTLE (NO PICK AND DROP WILL BE MADE). AT NEWCASTLE TURN RIGHT ONTO N11 PROCEED STRAIGHT ONTO VOLKRUST (REFESHMENT POINT) NO PICK UP. THEN TURN RIGHT ONTO R-25 PROCEED STRAIGHT TO STANDERTON, HEIDENBURG AND BALFOUR (DROP CAN BE MADE) NO PICK UPS AND PROCEED STRAIGHT, THEN RIGHT ONTO N3 PROCEED STRAIGHT TO JOHANNESBURG AND PASS BOKSBURG, VOSLORUS DROP CAN BE MADE AND THEN TURN LEFT ONTO M2 PROCEED STRAIGHT ALONG M2, THEN TURN LEFT ONTO RISSIK STREET ONTO WOLMARANS STREET, THEN TURN ONTO WANDERERS STREET PROCEED STRAIGHT AND ENTER PARK CITY MAIN TAXI RANK OFF LOAD AND RETURN BACK USING THE SAME ROUTE.
- 12.6 FROM HLABISA TAXI RANK TURN RIGHT ONTO R-618 PROCEED STRAIGHT, TURN RIGHT BEFORE HIGHWAY BRIDGE JOIN N2 PROCEED STRAIGHT PASS PONGOLA AND PROCEED STRAIGHT PASS PIET RETIEF PROCEED STRAIGHT ERMELO, BETHAL, TRICHARDT, KINNROSS JOIN N2 AND LEANDRA, PROCEED STRAIGHT THEN TURN RIGHT AT GOLF SPORT ON TO N17 PASS SPRINGS PROCEED STRAIGHT, TURN RIGHT ON TO N3 PROCEED STRAIGHT, THEN TURN LEFT ON TO ROCKEY STREET PROCEED STRAIGHT, TURN RIGHT ON TO HARRISON STREET PROCEED STRAIGHT THEN TURN LEFT ON TO DEVILLIERS STREET PROCEED STRAIGHT THEN TURN LEFT ON TO WANDERERS STREET PROCEED STRAIGHT AND ENTER PARK CITY MAIN TAXI RANK, OFF LOAD AND LOAD, RETURN BACK USING THE SAME ROUTE



LGKZNG13-2017-JUL

**REGION: ALL** 

12.7 FROM HLABISA TAXI RANK TURN RIGHT ON TO R-618 PROCEED STRAIGHT AND TURN RIGHT ON TO P-735, PROCEED STRAIGHT AND TURN RIGHT ON TO L-1742 PROCEED STRAIGHT UNTIL YOU REACH A DEAD END THEN MAKE A U-TURN AND THEN RETURN BACK TO P-735 THEN TURN RIGHT AND PROCEED STRAIGHT ONTO P-735 TURN RIGHT ONTO L-104 AND PROCEED STRAIGHT UNTIL YOU REACH A DEAD END AND MAKE A U-TURN AND RETURN TO P-735 THEN TURN RIGHT PROCEED STRAIGHT UNTIL YOU REACH L-1124 THEN MAKE A U-TURN AND RETURN TO HLABISA TAXI RANK ON THE SAME ROUTE WHILE PICKING AND DROPPING PASSENGERS ALONG THE WAY.

12.8 FROM HLABISA TAXI RANK TURN RIGHT ON TO R-618 PROCEED STRAIGHT, THEN TURN RIGHT ON THE CIRCLE, SHORT LEFT TURN ONTO P-451 PROCEED STRAIGHT, TURN RIGHT ONTO D-1905 PROCEED STRAIGHT, TURN RIGHT ONTO L-1326, PROCEED STRAIGHT UNTIL YOU REACH A DEAD END ROAD AND MAKE A U TURN PROCEED STRAIGHT TO HLABISA TAXI RANK ONTO THE SAME ROUTE AND PICKING AND DROPPING PASSENGERS ALONG THE WAY.



LGKZNG13-2017-JUL

**REGION: ALL** 

1) Application Number: APP0086335

3) Applicant: DN XULU ID NO. 5608200890080

Association: UPPER HLABISA TAXI OWNERS

**ASSOCIATION** 

5) Existing Licence Holder: NOT APPLICABLE

**ID NO.** NOT APPLICABLE

2) Gazette Number: LGKZNG13-2017-JUL

4) Applicant Address: PO BOX 750 HLABISA 3937

6) Existing Licence Holder Address:

NOT APPLICABLE

7) Type of application: ADD AUTHORISATIONS/ROUTES

9) Vehicle Type: MINIBUS

8) Operating Licence Number: LGKZN0603000332

20112110000000002

**10)** 1 X 13 (SEATED) + 0 (STANDING)

11) Region: UMKHANYAKUDE

- 12.1 FROM HLABISA TAXI RANK TURN RIGHT ON TO R-618, PROCEED STRAIGHT AND TURN RIGHT ON TO D2055 PROCEED STRAIGHT AND TURN RIGHT ON TO L-1752, PROCEED STRAIGHT UNTIL YOU REACH A
  DEAD END, THEN MAKE A U TURN, PROCEED STRAIGHT AND TURN RIGHT ON TO D-2055 PROCEED
  STRAIGHT AND TURN RIGHT ONTO L-2373 PROCEED STRAIGHT AND TURN RIGHT ONTO L2373
  PROCEED STRAIGHT UNTIL YOU REACH A DEAD END AND THEN MAKE A U TURN THEN GO BACK ON
  THE SAME ROUTE BACK TO HLABISA TAXI RANK. WHILE PICKING UP AND DROPPING OFF
  PASSENGERS ALONG THE WAY.
- 12.2 FROM HLABISA TAXI RANK TURN RIGHT ON TO R-618 PROCEED STRAIGHT UNTIL YOU REACH BUXEDEN ON THE ROAD YOU PICKING AND DROPPING AND THEN YOU MAKE A U TURN AT BUXEDEN TO GO BACK TO HLABISA TAXI RANK ON HE SAME ROUTE PICKING AND DROPPING ALONG THE WAY.
- 12.3 FROM HLABISA TAXI RANK TURN RIGHT ON TO R-618 PROCEED STRAIGHT, THEN TURN RIGHT ONTO L-706, PROCEED STRAIGHT UNTIL YOU REACH A DEAD END THEN RETURN ONTO R-618 THEN RIGHT AND PROCEED STRAIGHT, TURN LEFT ONTO D-2460 AND PROCEED STRAIGHT UNTIL YOU REACH A DEAD END AND MAKE A U TURN BACK TO R-618 THEN TURN RIGHT TO HLABISA TAXI RANK ON THE SAME ROUTE WHILE PICKING AND DROPPING PASSENGERS ALONG THE WAY.
- 12.4 FROM HLABISA TAXI RANK TURN RIGHT ON TO R-618 PROCEED STRAIGHT, THEN TURN RIGHT ON THE CIRCLE, SHORT LEFT TURN ONTO P-451 PROCEED STRAIGHT, TURN RIGHT ONTO D-1905 PROCEED STRAIGHT, TURN RIGHT ONTO L-1326, PROCEED STRAIGHT UNTIL YOU REACH A DEAD END ROAD AND MAKE A U TURN PROCEED STRAIGHT TO HLABISA TAXI RANK ONTO THE SAME ROUTE AND PICKING AND DROPPING PASSENGERS ALONG THE WAY.
- FROM HLABISA TAXI RANK TURN LEFT ON TO R-618 PROCEED STRAIGHT THEN TURN RIGHT ON THE CIRCLE SHORT LEFT TURN ON TO P-451 PROCEED STRAIGHT TURN RIGHT ONTO D-1905 PROCEED STRAIGHT AND TURN RIGHT ONTO L-1729 PROCEED STRAIGHT AND TURN LEFT ON TO L-1993 PROCEED STRAIGHT UNTIL YOU REACH A DEAD END ROAD AND MAKE A U-TURN PROCEED ON THE SAME ROUTE AND TURN LEFT ON TO D-1905 PROCEED STRAIGHT, TURN RIGHT AND JOIN D-1923 PROCEED STRAIGHT UNTIL YOU REACH A DEAD END ROAD AND MAKE A U-TURN PROCEED ON THE SAME ROUTE AND TURN RIGHT JOIN P-475 PROCEED STRAIGHT, TURN LEFT AND JOIN P-453 PROCEED STRAIGHT UP TO HLUHLUWE TAXI RANK AND RETURN BACK TO HLABISA TAXI RANK ON THE SAME ROUTE WHILE PICKING AND DROPPING PASSENGERS ALONG THE WAY
- 12.6 FROM HLABISA TAXI RANK TURN LEFT ONTO R618 PROCEED STRAIGHT PASS NONGOMA STILL ONTO R618 PROCEED STRAIGHT THEN TURN LEFT ONTO R-69 PROCEED STRAIGHT PASS VRYHEID, TURN RIGHT ONTO R-33 AT BLOOD RIVER THEN TURN RIGHT ONTO R-34 PROCEED STRAIGHT PASS UTRECHT AND NEWCASTLE (NO PICK AND DROP WILL BE MADE). AT NEWCASTLE TURN RIGHT ONTO N11 PROCEED STRAIGHT ONTO VOLKRUST (REFESHMENT POINT) NO PICK UP. THEN TURN RIGHT ONTO R-25 PROCEED STRAIGHT TO STANDERTON, HEIDENBURG AND BALFOUR (DROP CAN BE MADE) NO PICK UPS AND PROCEED STRAIGHT, THEN RIGHT ONTO N3 PROCEED STRAIGHT TO JOHANNESBURG AND PASS BOKSBURG, VOSLORUS DROP CAN BE MADE AND THEN TURN LEFT ONTO M2 PROCEED STRAIGHT ALONG M2, THEN TURN LEFT ONTO RISSIK STREET ONTO WOLMARANS STREET, THEN TURN ONTO WANDERERS STREET PROCEED STRAIGHT AND ENTER PARK CITY MAIN TAXI RANK OFF LOAD AND RETURN BACK USING THE SAME ROUTE.



LGKZNG13-2017-JUL

**REGION: ALL** 

- 12.7 FROM HLABISA TAXI RANK TURN RIGHT ONTO R-618 PROCEED STRAIGHT, TURN RIGHT BEFORE HIGHWAY BRIDGE JOIN N2 PROCEED STRAIGHT PASS PONGOLA AND PROCEED STRAIGHT PASS PIET RETIEF PROCEED STRAIGHT ERMELO, BETHAL, TRICHARDT, KINNROSS JOIN N2 AND LEANDRA, PROCEED STRAIGHT THEN TURN RIGHT AT GOLF SPORT ON TO N17 PASS SPRINGS PROCEED STRAIGHT, TURN RIGHT ON TO N3 PROCEED STRAIGHT, THEN TURN LEFT ON TO ROCKEY STREET PROCEED STRAIGHT, TURN RIGHT ON TO HARRISON STREET PROCEED STRAIGHT THEN TURN LEFT ON TO DEVILLIERS STREET PROCEED STRAIGHT THEN TURN LEFT ON TO WANDERERS STREET PROCEED STRAIGHT AND ENTER PARK CITY MAIN TAXI RANK, OFF LOAD AND LOAD, RETURN BACK USING THE SAME ROUTE
- 12.8 FROM HLABISA TAXI RANK TURN RIGHT ON TO R-618 PROCEED STRAIGHT AND TURN RIGHT ON TO P-735, PROCEED STRAIGHT AND TURN RIGHT ON TO L-1742 PROCEED STRAIGHT UNTIL YOU REACH A DEAD END THEN MAKE A U-TURN AND THEN RETURN BACK TO P-735 THEN TURN RIGHT AND PROCEED STRAIGHT ONTO P-735 TURN RIGHT ONTO L-104 AND PROCEED STRAIGHT UNTIL YOU REACH A DEAD END AND MAKE A U-TURN AND RETURN TO P-735 THEN TURN RIGHT PROCEED STRAIGHT UNTIL YOU REACH L-1124 THEN MAKE A U-TURN AND RETURN TO HLABISA TAXI RANK ON THE SAME ROUTE WHILE PICKING AND DROPPING PASSENGERS ALONG THE WAY.



LGKZNG13-2017-JUL **REGION: ALL** 

**Application Number: APP0086640** 

Applicant: MA NTOMBELA 3) ID NO. 5507165580084

Association: VRYHEID TAXI ASSOCIATION

2) Gazette Number: LGKZNG13-2017-JUL

4) **Applicant Address:** P O BOX 653 **VRYHEID** KWAZULU NATAL

Existing Licence Holder: NOT APPLICABLE 5)

**ID NO. NOT APPLICABLE** 

**Existing Licence Holder Address:** NOT APPLICABLE 6)

Type of application: ADD AUTHORISATIONS/ROUTES 7)

Vehicle Type: MINIBUS

**Operating Licence Number:** 8) LGKZN0803000538

10) 1 X 15 (SEATED) + 0 (STANDING)

11) Region: ZULULAND

12.1 FROM VRYHEID PLAZA TAXI RANK TURN LEFT TO KERK STREET, KERK BECOMES STRETCH CRESCENT, LEFT TO R 69, LEFT TO P 34/4 BECOMES MARSHALK STREET, BECOMES HOOG STREET, TURN RIGHT TO R 33, PASS PAUL PIETERSBURG, AND CONTINUE ALONG R 33, TURN LEFT TO N 2, BECOMES CHURCH STREET WHEN ENTERING PIET RETIEF, OFF RAMP AND TURN LEFT TO BRAND STREET AND TURN RIGHT TO PIET RETIEF TAXI RANK AND RETURN ON THE SAME ROUTE. ALTERNATIVE ROUTE



**REGION: ALL** 

LGKZNG13-2017-JUL

Application Number: APP0086641

3) Applicant: MN MDLALOSE ID NO. 4201010420081

Association: VRYHEID TAXI ASSOCIATION

2) Gazette Number: LGKZNG13-2017-JUL

4) Applicant Address: P O BOX 9852

**VRYHEID VYRHEID** 

KWA-ZULU NATAL

3100

Existing Licence Holder: NOT APPLICABLE 5) 6) **Existing Licence Holder Address: NOT APPLICABLE** 

**ID NO. NOT APPLICABLE** 

Vehicle Type: MINIBUS

Type of application: ADD AUTHORISATIONS/ROUTES 7)

**Operating Licence Number:** 8)

LGKZN0803000673

10) 1 X 13 (SEATED) + 0 (STANDING)

11) Region: ZULULAND

12.1 FROM VRYHEID PLAZA TAXI RANK TURN LEFT TO KERK STREET, KERK BECOMES STRETCH CRESCENT, LEFT TO R 69, LEFT TO P 34/4 BECOMES MARSHALK STREET, BECOMES HOOG STREET, TURN RIGHT TO R 33, PASS PAUL PIETERSBURG, AND CONTINUE ALONG R 33, TURN LEFT TO N 2, BECOMES CHURCH STREET WHEN ENTERING PIET RETIEF, OFF RAMP AND TURN LEFT TO BRAND STREET AND TURN RIGHT TO PIET RETIEF TAXI RANK AND RETURN ON THE SAME ROUTE. ALTERNATIVE ROUTE



LGKZNG13-2017-JUL **REGION: ALL** 

**Application Number: APP0086642** 

3) Applicant: KA ZULU **ID NO.** 5110260567088

Association: VRYHEID TAXI ASSOCIATION

2) Gazette Number: LGKZNG13-2017-JUL

4) Applicant Address: P O BOX 2119 **VRYHEID** KWAZULU NATAL

Existing Licence Holder: NOT APPLICABLE 5)

**ID NO. NOT APPLICABLE** 

**Existing Licence Holder Address:** NOT APPLICABLE 6)

Type of application: ADD AUTHORISATIONS/ROUTES 7)

Vehicle Type: MINIBUS

**Operating Licence Number:** 8) LGKZN0803000370

10) 1 X 13 (SEATED) + 0 (STANDING)

11) Region: ZULULAND

12.1 FROM VRYHEID PLAZA TAXI RANK TURN LEFT TO KERK STREET, KERK BECOMES STRETCH CRESCENT, LEFT TO R 69, LEFT TO P 34/4 BECOMES MARSHALK STREET, BECOMES HOOG STREET, TURN RIGHT TO R 33, PASS PAUL PIETERSBURG, AND CONTINUE ALONG R 33, TURN LEFT TO N 2, BECOMES CHURCH STREET WHEN ENTERING PIET RETIEF, OFF RAMP AND TURN LEFT TO BRAND STREET AND TURN RIGHT TO PIET RETIEF TAXI RANK AND RETURN ON THE SAME ROUTE. ALTERNATIVE ROUTE



LGKZNG13-2017-JUL

**REGION: ALL** 

1) Application Number: APP0086644

Applicant: GS MLAMBO ID NO. 6802275444084

3)

Association: VRYHEID TAXI ASSOCIATION

2) Gazette Number: LGKZNG13-2017-JUL

4) Applicant Address: P.O BOX 9980 VRYHEID KWAZULU- NATAL

3100

5) Existing Licence Holder: NOT APPLICABLE

**ID NO.** NOT APPLICABLE

Vehicle Type: MINIBUS

6) Existing Licence Holder Address:

**Operating Licence Number:** 

NOT APPLICABLE

LGKZN0803000536

7) Type of application: ADD AUTHORISATIONS/ROUTES

Mr. of the second

**10)** 1 X 13 (SEATED) + 0 (STANDING)

11) Region: ZULULAND

12.1 FROM VRYHEID PLAZA TAXI RANK TURN LEFT TO KERK STREET, KERK BECOMES STRETCH CRESCENT, LEFT TO R 69, LEFT TO P 34/4 BECOMES MARSHALK STREET, BECOMES HOOG STREET, TURN RIGHT TO R 33, PASS PAUL PIETERSBURG, AND CONTINUE ALONG R 33, TURN LEFT TO N 2, BECOMES CHURCH STREET WHEN ENTERING PIET RETIEF, OFF RAMP AND TURN LEFT TO BRAND STREET AND TURN RIGHT TO PIET RETIEF TAXI RANK AND RETURN ON THE SAME ROUTE. ALTERNATIVE ROUTE

FROM VRYHEID TAXI RANK TURN RIGHT TO KERK STREET, RIGHT TO EMMETT STREET, BECOMES R 33, LEFT TO MARSHALK STREET, BECOMES HOOG STREET, RIGHT TO R 33, PASS PAUL PIETERSBURG, LEFT TO N 2, BECOMES CHURCH STREET WHEN ENTERING PIET RETIEF, OFF RAMP AND TURN LEFT TO BRAND STREET, AND TURN RIGHT TO PIET RETIEF TAXI RANK AND RETURN ON THE SAME ROUTE.

8)



LGKZNG13-2017-JUL **REGION: ALL** 

**Application Number: APP0086645** 

3) Applicant: GS MLAMBO ID NO. 6802275444084

Association: VRYHEID TAXI ASSOCIATION

2) Gazette Number: LGKZNG13-2017-JUL

4) **Applicant Address:** P.O BOX 9980 **VRYHEID** KWAZULU- NATAL

Existing Licence Holder: NOT APPLICABLE 5)

**ID NO. NOT APPLICABLE** 

**Existing Licence Holder Address:** NOT APPLICABLE 6)

Type of application: ADD AUTHORISATIONS/ROUTES 7)

Vehicle Type: MINIBUS

**Operating Licence Number:** 8) LGKZN0803000552

10) 1 X 13 (SEATED) + 0 (STANDING)

11) Region: ZULULAND

12.1 FROM VRYHEID PLAZA TAXI RANK TURN LEFT TO KERK STREET, KERK BECOMES STRETCH CRESCENT, LEFT TO R 69, LEFT TO P 34/4 BECOMES MARSHALK STREET, BECOMES HOOG STREET, TURN RIGHT TO R 33, PASS PAUL PIETERSBURG, AND CONTINUE ALONG R 33, TURN LEFT TO N 2, BECOMES CHURCH STREET WHEN ENTERING PIET RETIEF, OFF RAMP AND TURN LEFT TO BRAND STREET AND TURN RIGHT TO PIET RETIEF TAXI RANK AND RETURN ON THE SAME ROUTE. ALTERNATIVE ROUTE



**REGION: ALL** 

LGKZNG13-2017-JUL

**Application Number: APP0086646** 

3) Applicant: MP MLAMBO ID NO. 8506105948085

Association: VRYHEID TAXI ASSOCIATION

2) Gazette Number: LGKZNG13-2017-JUL

4) Applicant Address: P.O. BOX 1086 **VRYHEID** 

KWAZULU - NATAL

Existing Licence Holder: NOT APPLICABLE 5)

**ID NO. NOT APPLICABLE** 

Vehicle Type: MINIBUS

**Existing Licence Holder Address:** 6)

**NOT APPLICABLE** 

Type of application: ADD AUTHORISATIONS/ROUTES 7)

8)

**Operating Licence Number:** 

LGKZN0803000559

10) 1 X 15 (SEATED) + 0 (STANDING)

11) Region: ZULULAND

12.1 FROM VRYHEID PLAZA TAXI RANK TURN LEFT TO KERK STREET, KERK BECOMES STRETCH CRESCENT, LEFT TO R 69, LEFT TO P 34/4 BECOMES MARSHALK STREET, BECOMES HOOG STREET, TURN RIGHT TO R 33, PASS PAUL PIETERSBURG, AND CONTINUE ALONG R 33, TURN LEFT TO N 2, BECOMES CHURCH STREET WHEN ENTERING PIET RETIEF, OFF RAMP AND TURN LEFT TO BRAND STREET AND TURN RIGHT TO PIET RETIEF TAXI RANK AND RETURN ON THE SAME ROUTE. ALTERNATIVE ROUTE



LGKZNG13-2017-JUL **REGION: ALL** 

**Application Number: APP0086648** 

Applicant: SV SIBIYA 3) ID NO. 5805040556083

Association: VRYHEID TAXI ASSOCIATION

2) Gazette Number: LGKZNG13-2017-JUL

Applicant Address: 4) P O BOX 1548 **VRYHEID** 

3100

Existing Licence Holder: NOT APPLICABLE 5)

**ID NO. NOT APPLICABLE** 

**Existing Licence Holder Address:** 

NOT APPLICABLE

7) Type of application: ADD AUTHORISATIONS/ROUTES **Operating Licence Number:** LGKZN0803000547

Vehicle Type: MINIBUS 9)

1 X 15 (SEATED) + 0 (STANDING) 10)

11) Region: ZULULAND

12.1 FROM VRYHEID PLAZA TAXI RANK TURN LEFT TO KERK STREET, KERK BECOMES STRETCH CRESCENT, LEFT TO R 69, LEFT TO P 34/4 BECOMES MARSHALK STREET, BECOMES HOOG STREET, TURN RIGHT TO R 33, PASS PAUL PIETERSBURG, AND CONTINUE ALONG R 33, TURN LEFT TO N 2, BECOMES CHURCH STREET WHEN ENTERING PIET RETIEF, OFF RAMP AND TURN LEFT TO BRAND STREET AND TURN RIGHT TO PIET RETIEF TAXI RANK AND RETURN ON THE SAME ROUTE. ALTERNATIVE ROUTE

FROM VRYHEID TAXI RANK TURN RIGHT TO KERK STREET, RIGHT TO EMMETT STREET, BECOMES R 33, LEFT TO MARSHALK STREET, BECOMES HOOG STREET, RIGHT TO R 33, PASS PAUL PIETERSBURG, LEFT TO N 2, BECOMES CHURCH STREET WHEN ENTERING PIET RETIEF, OFF RAMP AND TURN LEFT TO BRAND STREET, AND TURN RIGHT TO PIET RETIEF TAXI RANK AND RETURN ON THE SAME ROUTE.

8)



GAZETTE LGKZNG13-2017-JUL

REGION: ALL

1) Application Number: APP0086649

Applicant: RV DLAMINI ID NO. 7011165301086

3)

Association: VRYHEID TAXI ASSOCIATION

2) Gazette Number: LGKZNG13-2017-JUL

4) Applicant Address: P O BOX 1206 VRYHEID

3100

5) Existing Licence Holder: NOT APPLICABLE

**ID NO. NOT APPLICABLE** 

6) Existing Licence Holder Address:

NOT APPLICABLE

7) Type of application: ADD AUTHORISATIONS/ROUTES 8)

Operating Licence Number: LKNKZN016187

9) Vehicle Type: NOT AVAILABLE

11) Region: ZULULAND

**10)** 1 X 15 (SEATED) + 0 (STANDING)

12.1 FROM VRYHEID PLAZA TAXI RANK TURN LEFT TO KERK STREET, KERK BECOMES STRETCH CRESCENT, LEFT TO R 69, LEFT TO P 34/4 BECOMES MARSHALK STREET, BECOMES HOOG STREET, TURN RIGHT TO R 33, PASS PAUL PIETERSBURG, AND CONTINUE ALONG R 33, TURN LEFT TO N 2, BECOMES CHURCH STREET WHEN ENTERING PIET RETIEF, OFF RAMP AND TURN LEFT TO BRAND STREET AND TURN RIGHT TO PIET RETIEF TAXI RANK AND RETURN ON THE SAME ROUTE. AI TERNATIVE ROUTE



LGKZNG13-2017-JUL REGION: ALL

1) Application Number: APP0086651

3) Applicant: M MTSHALI ID NO. 5202075459088

Association: VRYHEID TAXI ASSOCIATION

5) Existing Licence Holder: NOT APPLICABLE

ID NO. NOT APPLICABLE

7) Type of application: ADD AUTHORISATIONS/ROUTES

9) Vehicle Type: MINIBUS

11) Region: ZULULAND

2) Gazette Number: LGKZNG13-2017-JUL

4) Applicant Address: P O BOX3114 VRYHEID 3100

6) Existing Licence Holder Address: NOT APPLICABLE

Operating Licence Number: LGKZN0803000553

**10)** 1 X 14 (SEATED) + 0 (STANDING)

12.1 FROM VRYHEID PLAZA TAXI RANK TURN LEFT TO KERK STREET, KERK BECOMES STRETCH CRESCENT, LEFT TO R 69, LEFT TO P 34/4 BECOMES MARSHALK STREET, BECOMES HOOG STREET, TURN RIGHT TO R 33, PASS PAUL PIETERSBURG, AND CONTINUE ALONG R 33, TURN LEFT TO N 2, BECOMES CHURCH STREET WHEN ENTERING PIET RETIEF, OFF RAMP AND TURN LEFT TO BRAND STREET AND TURN RIGHT TO PIET RETIEF TAXI RANK AND RETURN ON THE SAME ROUTE. ALTERNATIVE ROUTE



LGKZNG13-2017-JUL REGION: ALL

1) Application Number: APP0086652

3) Applicant: BM ZULU ID NO. 3601015276084

**Association:** VRYHEID TAXI ASSOCIATION

2) Gazette Number: LGKZNG13-2017-JUL

4) Applicant Address: P O BOX 714 VRYHEID KWAZULU NATAL

3105

5) Existing Licence Holder: NOT APPLICABLE

**ID NO. NOT APPLICABLE** 

6) Existing Licence Holder Address:

NOT APPLICABLE

7) Type of application: ADD AUTHORISATIONS/ROUTES 8)

L3 **0)** 

**Operating Licence Number: LKNKZN017495** 

9) Vehicle Type: NOT AVAILABLE

**10)** 1 X 15 (SEATED) + 0 (STANDING)

11) Region: ZULULAND

12.1 FROM VRYHEID PLAZA TAXI RANK TURN LEFT TO KERK STREET, KERK BECOMES STRETCH CRESCENT, LEFT TO R 69, LEFT TO P 34/4 BECOMES MARSHALK STREET, BECOMES HOOG STREET, TURN RIGHT TO R 33, PASS PAUL PIETERSBURG, AND CONTINUE ALONG R 33, TURN LEFT TO N 2, BECOMES CHURCH STREET WHEN ENTERING PIET RETIEF, OFF RAMP AND TURN LEFT TO BRAND STREET AND TURN RIGHT TO PIET RETIEF TAXI RANK AND RETURN ON THE SAME ROUTE. ALTERNATIVE ROUTE



LGKZNG13-2017-JUL **REGION: ALL** 

**Application Number: APP0086654** 

3) Applicant: N MAGAGULA **ID NO.** 5001035499089

Association: VRYHEID TAXI ASSOCIATION

2) Gazette Number: LGKZNG13-2017-JUL

4) Applicant Address: PO BOX 1548 **VRYHEID** 

3100

Existing Licence Holder: NOT APPLICABLE 5)

**ID NO. NOT APPLICABLE** 

**Existing Licence Holder Address:** 

NOT APPLICABLE

7) Type of application: ADD AUTHORISATIONS/ROUTES

**Operating Licence Number:** 8) LGKZN0803000096

Vehicle Type: MINIBUS 9)

1 X 15 (SEATED) + 0 (STANDING) 10)

11) Region: ZULULAND

12.1 FROM VRYHEID PLAZA TAXI RANK TURN LEFT TO KERK STREET, KERK BECOMES STRETCH CRESCENT, LEFT TO R 69, LEFT TO P 34/4 BECOMES MARSHALK STREET, BECOMES HOOG STREET, TURN RIGHT TO R 33, PASS PAUL PIETERSBURG, AND CONTINUE ALONG R 33, TURN LEFT TO N 2, BECOMES CHURCH STREET WHEN ENTERING PIET RETIEF, OFF RAMP AND TURN LEFT TO BRAND STREET AND TURN RIGHT TO PIET RETIEF TAXI RANK AND RETURN ON THE SAME ROUTE. ALTERNATIVE ROUTE



LGKZNG13-2017-JUL REGION: ALL

1) Application Number: APP0086670

3) Applicant: ME ZULU ID NO. 5401245433086

**Association:** VRYHEID TAXI ASSOCIATION

2) Gazette Number: LGKZNG13-2017-JUL

4) Applicant Address: P O BOX 9511 VRYHEID KWAZULU-NATAL

3100

5) Existing Licence Holder: NOT APPLICABLE

**ID NO.** NOT APPLICABLE

6) Existing Licence Holder Address:

NOT APPLICABLE

7) Type of application: ADD AUTHORISATIONS/ROUTES 8) Operating Licence Number: LKNKZN017796

9) Vehicle Type: NOT AVAILABLE 10) 1 X 13 (SEATED) + 0 (STANDING)

11) Region: ZULULAND

12.1 FROM VRYHEID PLAZA TAXI RANK TURN LEFT TO KERK STREET, KERK BECOMES STRETCH CRESCENT, LEFT TO R 69, LEFT TO P 34/4 BECOMES MARSHALK STREET, BECOMES HOOG STREET, TURN RIGHT TO R 33, PASS PAUL PIETERSBURG, AND CONTINUE ALONG R 33, TURN LEFT TO N 2, BECOMES CHURCH STREET WHEN ENTERING PIET RETIEF, OFF RAMP AND TURN LEFT TO BRAND STREET AND TURN RIGHT TO PIET RETIEF TAXI RANK AND RETURN ON THE SAME ROUTE. ALTERNATIVE ROUTE

# **CONTINUES ON PAGE 130 - PART 2**



# KwaZulu-Natal Province KwaZulu-Natal Province Isifundazwe saKwaZulu-Natali

## Provincial Gazette • Provinsiale Koerant • Igazethi Yesifundazwe

(Registered at the post office as a newspaper) • (As 'n nuusblad by die poskantoor geregistreer) (Irejistiwee njengephephandaba eposihhovisi)

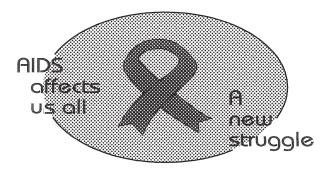
**PIETERMARITZBURG** 

Vol. 11

3 AUGUST 2017 3 AUGUSTUS 2017 3 KUNCWABA 2017 No. 1863

# Part 2 of 3

## We all have the power to prevent AIDS



Prevention is the cure

AIDS HEWUNE

0800 012 322

DEPARTMENT OF HEALTH

N.B. The Government Printing Works will not be held responsible for the quality of "Hard Copies" or "Electronic Files" submitted for publication purposes







LGKZNG13-2017-JUL REGION: ALL

1) Application Number: APP0089143

3) Applicant: SS ZISONGO ID NO. 6711275394084

Association: NOT AVAILABLE

5) Existing Licence Holder: NOT APPLICABLE

**ID NO.** NOT APPLICABLE

7) Type of application: NEW OPERATING LICENCE

9) Vehicle Type: METERED TAXI

11) Region: UMKHANYAKUDE

2) Gazette Number: LGKZNG13-2017-JUL

4) Applicant Address: P.O. BOX 599 HLUHLUWE 3960

6) Existing Licence Holder Address:

NOT APPLICABLE

8) Operating Licence Number: NOTAVAILABLE

**10)** 1 X 0-8 (SEATED) + 0 (STANDING)

**12.1** from umkhumbi lodge in uhluhluwe to places within the 50km radius and return.



**REGION: ALL** 

LGKZNG13-2017-JUL

**Application Number: APP0089503** 

3) Applicant: HL LUTHULI ID NO. 7902185544087 **Association: NOT AVAILABLE** 

**ID NO. NOT APPLICABLE** 

Type of application: NEW OPERATING LICENCE

Vehicle Type: OTHER 11) Region: DURBAN WEST

Existing Licence Holder: NOT APPLICABLE

6) **Existing Licence Holder Address:** NOT APPLICABLE

Applicant Address:

**HAMMARSDALE** 

PO BOX223

**Operating Licence Number: NOTAVAILABLE** 

Gazette Number: LGKZNG13-2017-JUL

1 X 0 (SEATED) 10)

START TIME AT 6HOO

FROM HOUSE NO.3112 SANKONTSHE DRIVE PICK UP AT MGENGE STORE, NOMPE MKHIZE, ANDISWA MKHIZE AND OWAMI MKHIZE. GO TO GOQO STORE PICK UP SINGATHA MKHIZE, KUPHELELE MKHIZE AND SPHIWE MKHIZE. GO TO KHOZA STORE PICK UP MASI MAGCABA, ESETHU MSOMI AND ESIHLE MSOMI. GO TO THEMBALAMAMBO PICK UP LWANDILE NDLOVU, LIYABONGWA NKATSHANE AND LUYANDA NTSHANGASE. GO TO ESTON STORE AND PICK UP NANDISA SCOT, AMAHLE AND SIBAHLE.

2)

4)

AS IT IS ESTON PRIMARY SCHOOL AND OFF-LOAD THE COMMUTERS. PARK THE VEHICLE TIL 14H30 AND TAKE THE COMMUTERS BACK TO THEIR HOMESTEAD USING THE SAME ROUTE. THEN DRIVE BACK HOME AND PARK THE VEHICLE AT 16H30.



LGKZNG13-2017-JUL

**REGION: ALL** 

1) Application Number: APP0089932

3) Applicant: LD MCHUNU ID NO. 6803060408086

Association: GRANGE AND WESTGATE TAXI

**ASSOCIATION** 

5) Existing Licence Holder: JT MCHUNU

ID NO. 6506255656084

2) Gazette Number: LGKZNG13-2017-JUL

4) Applicant Address: 11SOMERST ROAD RICHMOND CREST PIETERMARTZBURG KWA-ZULU NATAL 3201

6) Existing Licence Holder Address:

B 1683 KUNENEROAD MPUMALANGA TOWNSHIP HAMMERSDALE KWA-ZULU NATAL 3699

7) Type of application: DECEASED TRANSFER AND NEW 8)

OPERATING LICENCE

**10)** 1 X 14 (SEATED) + 0 (STANDING)

Operating Licence Number: LKNKZN016287

9) Vehicle Type: MINIBUS11) Region: UMGUNGUNDLOVU

**12.1** ROUTE 1:

GRANGE / WESTGATE TO CITY TERMINAL - PMB

Inbound route:

From Grange terminus off White and Turnbull Road into White Road, right into Jordan Road, right into Corbett, left into Jeffries Road, left into White Road, right into Trelawney Road, left into Richmond Road, into Alexandra Road, left into College Road, into West Street, right into Longmarket Street, left into Retief Street, left into Church Street, left into Old Market Street to City Terminus.

Outbound Route:

From City Terminus into Cemmericial Road, right into Loop Street, left into West Street, into College, right into Alexandra Road, into Richmond Road, right into Trelawney Road, right into White Road to Grange Terminus.

12.2 ROUTE 2:

GRANGE TERMINUS TO CITY TERMINUS (PMB) VIA CAMPS DRIFT:

Inbound route:

From Grange Terminus at White Road / Turnbull Road, into White Road, left into Hartford Road, right into Slangspruit Road, into Pentritch Road, left into Camps Drift Road, left into Barnsley return to Camps Drift, right into Edendale Road, right into Longmarket Street, left to Ritief Street, left into Pietermaritz Street, left into Boshoff Street, right into Church Street, left into old Market Road to City Terminus.

Outbound Route:

From City Terminus into Commercial Road, right into Loop Street, left into Edendale, left into Camps Drift Road, right into Barnsley Road, return to Camps Drift Road, right into Pentritch Road into Slangspruit, left into Hartford, right into White Road to terminus at White / Turnbull Road.



#### **12.3** ROUTE 3:

NAPIERVILLE TO CITY TERMINUS (VIA EDENDALE ROAD):

#### Inbound route:

From Terminus at New Prison PMB into Eugene Marais Road, left into Roy Campbell Dr, left into Langenhoven Road, right into Arum Road, right into Roy Campbell Dr, right into Eugene Marais Road, right into Sherwood Road, right into Devonshire Road, left into Edendale Road, right into Longmarket Street, left into Retief Street, left into Church Street, left into Old Market to City Terminus.

#### Outbound Route:

From City Terminus into Commercial Road, right into Loop Street, left into Edendale Road, right into Devonshire, into Eugene Marais to terminus at New Prison PMB.



LGKZNG13-2017-JUL

**REGION: ALL** 

**Application Number: APP0089934** 

Applicant: Z KUBONE 3) ID NO. 5403050358085

Association: RICHMOND TAXI OWNERS

**ASSOCIATIONS** 

Existing Licence Holder: N KUBONE 5)

**ID NO.** 5012255685083

2) Gazette Number: LGKZNG13-2017-JUL

4) **Applicant Address:** P O BOX 998 RICHMOND KWA-ZULU NATAL 3780

**Existing Licence Holder Address:** 

P O BOX 378 **RICHMOND** KWAZULU-NATAL **KWA-ZULU NATAL** 3780

Type of application: DECEASED TRANSFER AND NEW 8) 7)

OPERATING LICENCE

Vehicle Type: MINIBUS

Operating Licence Number: LKNKZN0122155

10) 1 X 15 (SEATED) + 0 (STANDING)

11) Region: UMGUNGUNDLOVU

12.1 Route 2

Masangazane to Richmond

INBOUND (FORWARD)

From (Origin): Masangazane - P121/D388 (KPX0025)

Route: Passing: P121, Shepstone

To (Destination): Richmond Rank No.1-off Shepstone Street (KPX0023)

OUTBOUND (RETURN)

From (Origin): Richmond Rank No.1-off Shepstone Street (KPX0023)

Route: Passing: Shepstone, P121 To (Destination): Masangazane – P121/D388 (KPX0025)

12.2 Route 5

Gengeshe to Richmond

INBOUND - FORWARD From (Origin) Gengeshe

Route - Passing: D684, P121,MR5,Shepstone Street

To (Destination): Richmond Rank No.1 Shepstone Street (KPX0024)

**OUTBOUND - RETURN** 

From (Origin):Richmond Rank No.1 Shepstone Street (KPX0024)

Route - Passing: Sheptsone Street, MR5, P121,D684

To (Destination): Gengeshe



GAZETTE LGKZNG13-2017-JUL

REGION: ALL

12.3 Route 7

Ndaleni to Richmond

INBOUND - FORWARD

From (Origin): Ndaleni

Route - Passing: D1229, Shepstone Street

To (Destination): Richmond Rank NO. 1-Shepstone Street (KPX0024)

OUTBOUND - RETURN

From (Origin): Richmond Rank No. 1-Shepstone Street (KPX0024)

Route - Passing: Shepstone Street, D1229

To (Destination): Ndaleni

**12.4** ROUTE 9

Simozomeni to Richmond

INBOUND - FORWARD

From (Origin): Simozomeni

Route - Passing: D1230, D1229, Shepstone Street

To (Destination): Richmond Rank No.1-Shepstone Street (KPX0024)

OUTBOUND - RETURN

From (Origin): Richmond Rank No.1-Shepstone Street (KPX0024)

Route - Passing: Shepstone Street, D1229,d1231, D1230

To (Destination): Simozomeni



GAZETTE LGKZNG13-2017-JUL

**REGION: ALL** 

	1 Tovilice of Kwazulu-Natai		
1)	Application Number: APP0089946	2)	Gazette Number: LGKZNG13-2017-JUL
3)	Applicant: B SIMELANE ID NO. 5108105483081 Association: INSELENI TAXI ASSOCIATION	4)	Applicant Address: PO BOX 82402 EMPANGENI 3880
5)	Existing Licence Holder: NOT APPLICABLE ID NO. NOT APPLICABLE	6)	Existing Licence Holder Address: NOT APPLICABLE
7)	Type of application: NEW OPERATING LICENCE	8)	Operating Licence Number: NOTAVAILABLE
9)	Vehicle Type: MINIBUS	10)	1 X 15 (SEATED) + 0 (STANDING)
11) Region: UTHUNGULU			
12.1	NSELENI TO MTUBATUBA.		
	NSELENI TAXI RANK TURN LEFT INTO N2, PROCEED ALONG N2 AND TURN RIGHT INTO R102 & PROCEED TO MTUBATUBA TAXI RANK AND RETURN.		
12.2	NSELENI INTO N2, PROCEED ALONG N2, TURN LEFT INTO MKHUZE TAXI RANK AND RETURN.		
12.3	NSELENI TAXI RANK TO EMPANGENI TURN RIGHT JOINING N2 SOUTH DRIVING TO EMPANGENI RAIL, TURN RIGHT LEAVING N2 TO R34 ROAD TO EMPANGENI RAIL, TURN LEFT TO MAIN ROAD THEN TURN RIGHT BY USING TANNER ROAD, LEAVE TANNER ROAD STRAIGHT TO THE TAXI RANK AT EMPANGENI RAIL, THEN DRIVE TO EMPANGENI UP TOWN BY USING TANNER ROAD, TURN LEFT JOINING MAXWELL STREET, TURN LEFT TO EMPANGENI TAXI RANK AND RETURN.		



LGKZNG13-2017-JUL **REGION: ALL** 

**Application Number: APP0089986** 

Applicant: LN ZONDI ID NO. 7507076273082

3)

Association: ZWARTKOP TAXI ASSOCIATION

Gazette Number: LGKZNG13-2017-JUL 2)

4) Applicant Address: SUIT 269 PRIVATE BAG X9118 **PIETERMARITZBURG** KWAZULU NATAL

5) Existing Licence Holder: NOT APPLICABLE

**ID NO. NOT APPLICABLE** 

6) **Existing Licence Holder Address:** 

NOT APPLICABLE

Type of application: NEW OPERATING LICENCE

Vehicle Type: MINIBUS

**Operating Licence Number:** 8) LGKZN0403000967

10) 1 X 14 (SEATED) + 0 (STANDING)

11) Region: UMGUNGUNDLOVU

12.1 ZWARTKOP TAXI ASSOCIATION.

1.1 FROM GUBESHE TO RETIEF STREET TERMINAL.

INBOUND: FROM GUBESHE TERMINUS INTO AND ALONG P399 INTO ZM109, INTO MR139, INTO SWEETWATERS ROAD, INTO SWARTKOP ROAD, INTO MAYORS WALK ( M80), INTO AND ALONG BERG STREET TO THE RANK AT THE CORNER OF RETIEF AND BERG STREET.

1.2 FROM RETIFE STREET TERMINAL TO GURESHE

OUTBOUND: FROM RETIEF STREET TERMINAL INTO BERG STREET, LEFT INTO EAST STREET, LEFT INTO BOOM STREET, RIGHT INTO RETIEF STREET, LEFT INTO VICTORIA ROAD WHICH BECOMES WINSTON ROAD AND RIGHT INTO MAYORS WALK WHICH BECOMES SWARTKOP ROAD AND INTO SWEETWATERS ROAD (M80), INTO M139, INTO ZM109, INTO P399 AND PROCEED TO GUBESHE **TERMINUS** 

12.2 FROM HILTON COLLEGE INTO MR139, INTO HILTON (QUARRY SHOPPING CENTRE), RETURN TO N3 INTERSECTION AND RIGHT INTO N3, INTO DUNCAN MCKENZIE, AND INTO HYSLOP ROAD, INTO COMMERCIAL ROAD AND LEFT INTO LONGMARKET STREET AND LEFT INTO FREEDOM SQUARE( NEW TAXI RANK).

FROM CITY TERMINAL (FREEDOM SQUARE), RIGHT INTO CHURCH STREET, LEFT INTO BOSHOFF STREET, INTO CHATTERTON ROAD, INTO THE N3, INTO HILTON (QUARRY SHOPPING CENTRE) RETURN TO HILTON AND PROCEED TO HILTON COLLEGE; AS PER THE FORWARD ROUTE IN REVERSE;

FROM CITY TERMINAL (FREEDOM SQUARE), RIGHT INTO CHURCH STREET, AND LEFT INTO N3, INTO HILTON ( QUARRY SHOPPING CENTRE). RETURN TO HILTON AND PROCEED TO HILTON COLLEGE AS PER THE FORWARD ROUTE IN REVERSE.

12.3 FROM ZAYEKA-BHEKIZIZWE SCHOOL (D1132), INTO AND ALONG P399 INTO ZM109, INTO MR139, INTO SWEETWATERS ROAD, INTO SWARTKOP ROAD, INTO MAYORS WALK (M80), INTO AND ALONG BERG STREET TO THE RANK AT THE CORNER OF RETIEF AND BERG STREET

FROM RETIEF STREET TERMINAL INTO BERG STREET, LEFT INTO EAST STREET, LEFT INTO BOOM STREET, RIGHT INTO RETIEF STREET, LEFT INTO VICTORIA ROAD WHICH BECOMES WINSTON ROAD AND RIGHT INTO MAYORS WALK WHICH BECOMES SWARTKOP ROAD AND INTO SWEETWATERS ROAD (M80), INTO M139, INTO ZM109, INTO P399 AND PROCEED TO ZAYEKA- BHEKIZIZWE SCHOOL (D1132).



12.4 4.1 FROM BHOBHONOMA (D1130)TO PIETERMARITZBURGH, RETIEF STREET TERMINAL.

INBOUND: FROM BHOBHONOMA, INTO AND ALONG P399 INTO ZM109, INTO MR139, INTO SWEETWATERS ROAD, INTO SWARTKOP ROAD, INTO MAYORS WALK ( M80), INTO AND ALONG BERG STREET TO THE RANK AT THE CORNER OF RETIEF AND BERG STREET.

4.2 FROM RETIEF STREET TERMINAL TO BHOBHONOMA (D1130).

OUTBOUND: FROM RETIEF STREET TERMINAL INTO BERG STREET, LEFT INTO EAST STREET, LEFT INTO BOOM STREET, RIGHT INTO RETIEF STREET, LEFT INTO VICTORIA ROAD WHICH BECOMES WINSTON ROAD AND RIGHT INTO MAYORS WALK WHICH BECOMES SWARTKOP ROAD AND INTO SWEETWATERS ROAD (M80), INTO M139, INTO ZM109, INTO P399 AND PROCEED TO BHOBHONOMA.

12.5 | 5 1 FROM EZIBONIVINI TO RETIFE STREET TERMINAL

INBOUND: FROM EZIBONIVINI, INTO AND ALONG P399 INTO ZM109, INTO MR139, INTO SWEETWATERS ROAD, INTO SWARTKOP ROAD, INTO MAYORS WALK ( M80), INTO AND ALONG BERG STREET TO THE RANK AT THE CORNER OF RETIEF AND BERG STREET.

5.2 FROM RETIEF STREET TERMINAL TO EZIBONIVINI (P142).

OUTBOUND: FROM RETIEF STREET TERMINAL INTO BERG STREET, LEFT INTO EAST STREET, LEFT INTO BOOM STREET, RIGHT INTO RETIEF STREET, LEFT INTO VICTORIA ROAD WHICH BECOMES WINSTON ROAD AND RIGHT INTO MAYORS WALK WHICH BECOMES SWARTKOP ROAD AND INTO SWEETWATERS ROAD (M80), INTO M139, INTO ZM109, INTO P399 AND PROCEED TO EZIBONIVINI.

**12.6** 6.1. FROM MBUTSHANA (A3683) TO HILTON HOTEL.

INBOUND: FROM MBUTSHANA, INTO P139 AND PROCED TO HILTON HOTEL DIRECT.

6.2. FROM HILTON HOTEL TO MBUTSHANA (A3683).

OUTBOUND: FROM HILTON HOTEL, INTO P 139 AND PROCEED TO MBUTSHANA DIRECT.

12.7 7.1. FROM GUBESHE TERMINUS TO SOMME STREET RANK (BELL TO HARVARD) KPH0003.

INBOUND: FROM GUBESHE TERMINUS, INTO MR139, INTO HILTON, INTO N3, INTO CAREL ORHTMANN ROAD, INTO DISTRICT ROAD, INTO WILSON ROAD, INTO ZEEDERBURGH ROAD WHICH BECOMES MAIN ROAD, INTO MORLING STREET AND PROCEED TO SOMME STREET RANK.

7.2 FROM SOMME STREET RANK TO GUBESHE

OUTBOUND: FROM SOMME STREET RANK, INTO MAIN ROAD WHICH BECOMES ZEEDERBURGH, INTO WILSON ROAD, DISTRICT ROAD, INTO CAREL OHRTMANN ROAD, INTO P367 INTO M139 AND PROCEED TO GUBESHE TERMINUS.

12.8 FROM MBUTSHANA, INTO AND ALONG P399 INTO ZM109, INTO MR139, INTO SWEETWATERS ROAD, INTO SWARTKOP ROAD, INTO MAYORS WALK (M80), INTO AND ALONG BERG STREET TO THE RANK AT THE CORNER OF RETIEF AND BERG STREET.

#### OUTBOUND

FROM RETIEF STREET TERMINAL INTO BERG STREET, LEFT INTO EAST STREET, LEFT INTO BOOM STREET, RIGHT INTO RETIEF STREET, LEFT INTO VICTORIA ROAD WHICH BECOMES WINSTON ROAD AND RIGHT INTO MAYORS WALK WHICH BECOMES SWARTKOP ROAD AND INTO SWEETWATERS ROAD (M80), INTO M139, INTO ZM109, INTO P399 AND PROCEED TO MBUTSHANA.



LGKZNG13-2017-JUL **REGION: ALL** 

**Application Number: APP0090005** 

3) Applicant: S GCABA ID NO. 3901150293088

Association: DURBAN LONG DISTANCE TAXI

ASSOCIATION

Existing Licence Holder: NOT APPLICABLE

**ID NO. NOT APPLICABLE** 

2) Gazette Number: LGKZNG13-2017-JUL

4) **Applicant Address:** 32 UMNGENI RD 273 UMNGENU CENTRE DURBAN, KWA ZULU NATAL 4001

**Existing Licence Holder Address:** 

NOT APPLICABLE

7) Type of application: NEW OPERATING LICENCE 8)

Vehicle Type: MINIBUS 11) Region: DURBAN CENTRAL Operating Licence Number: LKNKZN0145034

1 X 15 (SEATED) + 0 (STANDING) 10)

12.1 ROUTF 4

9)

From approved Taxi Ranks in Durban to approved Taxi Ranks in Mahlabathini direct and return

Forward Trip

Route:

From Crabbe Street Taxi Rank, into Osborne Street, into First Avenue / Stamfordhill Road into Argyle Road and join M4 proceed to N2 at Ballito, into and along N2 to R66, into and along R66 by passing Eshowe, into and along R34, right into and along R66 to Ulundi, into Princess Magogo Street to Ulundi Taxi Rank and return.

Return Trip

Route:

From Ulundi Taxi Rank into Princess Mgogo Street, into and along R66, into and along R34, into and along R66 by passing Eshowe, into and along N2, join M4 at Ballito, proceed along M4 to Durban, right into Argyle Road, left into Umgeni Road, right into Leopold Street, right into Warwick Avenue, right into Alice Street, left into Albert Street, into Umgeni Road to Crabbe Street Taxi Rank.

12.2

From approved Taxi Rank in Durban to approved Taxi Rank in Kranskop direct and return

Forward Trip

Route:

From Cartwright Flats Taxi Rank into Umgeni Road turn into Argyle Road and join M4 proceed to N2 at Ballito, proceed along N2 into and along R74 by passing Stanger to Kranskop, right into Main Road Kranskop to Kranskop Taxi Rank and return.

Return Trip

Route:

From Kranskop Taxi Rank, into Main Road, into and along R74 by passing Stanger, into and along N2, join M4 at Ballito, proceed along M4 to Durban, right into Argyle Road, left into Umgeni Road, right into Leopold Street, right into Warwick Avenue, right into Alice Street, left into Albert Street to Cartwright Flats Taxi Rank.



#### 12.3 DURBAN LONG DISTANCE TAXI ASSOCIATION

SCHEDULE "A"

**Provincial Routes** 

**ROUTE 1** 

1. From approved Taxi Rank in Durban to Approved Taxi Rank in Dundee direct and return

Forward trip

Route:

From Crabbe Street Taxi Rank, into Osborne Street, into First Avenue join Epsome Road, Umgeni Road into Leopold Street join N3 and proceed along N3 to R103 at Colenso, along R103 join N11 proceed to R692 to Dundee into and along R68 into Dundee and turn to Victoria Street Taxi Rank in Dundee and return.

Return Trip

Route:

From Victoria Street Taxi Rank into and along R68, into and along R692, into and along N11, into and along R103, join N3 at Colenso, into and along N3 to Durban, Old Dutch Road, Alice Street, left into Albert Street, Umgeni Road to Crabbe Street Taxi Rank.

#### **12.4** ROUTE3

From approved Taxi Rank in Durban to approved Taxi Rank in Richardsbay direct and return

Forward Trip

Route:

From Crabbe Street Taxi Rank, into Osborne Street, into First Avenue / Stamfordhill Road into Argyle Road join M4 proceed to N2 at Ballito, into and along N2 to R34, into and along R34 (John Ross Highway), into and along Bullion Road, into Kruger Rand Road to Richardsbay Taxi Rank and return.

Return Trip

Route:

From Richardsbay Taxi Rank, into Kruger Rand road, into and along Bullion road, along R34 (John Ross Highway), into and along N2, join M4 at Ballito, proceed along M4 to Durban, right into Argyle Road, left into Umgeni road, right into Leopold Street, right into Warwick avenue, right into Alice Street, left into Albert Street, into Umgeni Road into Crabbe Street Taxi Rank.

#### 12.5 ROUTE 5.

From approved Taxi Ranks in Durban to approved Taxi Ranks in Hluhluwe direct and return

Forward Trip

Route:

From Crabbe Street Taxi Rank, into Osborne Street, into First Avenue / Stamfordhill Road into Argyle Road join M4 proceed to N2 at Ballito, into and along N2 to R22 at Hluhluwe into and along R22, to Main Road Hluluwe, into Hluluwe Taxi Rank and return.

Return Trip

Route:

From Hluluwe Taxi Rank, into Main Road, into and along R22, into and along N2, join M4 at Ballito, proceed along M4 to Durban, right into Argyle Road, left into Umgeni Road, right into Leopold Street, right into Warwick Avenue, right into Alice Street, left into Albert Street, into Umgeni Road to Crabbe Street Taxi Rank



#### **12.6** ROUTE 6.

From approved Taxi Ranks in Durban to approved Taxi Ranks in Newcastle direct and return

Forward Trip

Route:

From Crabbe Street Taxi Rank, into Osborne Street, into First Avenue into Epsome Road and turn into Leopold Street, into and along N3 and proceed to R103 at Colenso into and along R103, into and along N11 to Newcastle, turn into Allen Street, into Kirkland Street, Voortrekker Street to Newcastle Taxi Rank and return.

Return Trip

Route:

From Newcastle Taxi Rank into Voortrekker Street, into Kirkland Street, into Allen Street, into and along N11, into and along R103, join N3 at Colenso, into and along N3 to Durban, into Old Dutch Road, Alice Street

#### **12.7** ROUTE 7

From approved Taxi Rank in Durban to approved Taxi Rank in Ladysmtih direct and return

Forward Trip

Route:

From Crabbe Street Taxi Rank, into Osborne Street into First Avenue, join Epsome Road, Umgeni Road into Leopold Street join N3 and proceed along N3, from N3 onto R103 at Colenso join N11 into Ladysmith and turn at Queen Street to Ladysmith Taxi Rank and return.

Return Trip

Route:

From Ladysmith Taxi Rank into Queen Street, into N11, into and along R103, join N3 at Colenso, into and along N3 to Durban, into Old Dutch Road, Alice Street, left into Albert Street, Umgeni Road to Crabbe Street Taxi Rank.

#### **12.8** ROUTE 9

From approved Taxi Rank in Durban to approved Taxi Ranks in Empangeni direct and return

Forward Trip

Route:

From Crabbe Street Taxi Rank, into Osborne Street, into First Avenue / Stamfordhill Road into Argyle Road join M4 proceed to N2 at Ballito, into and along N2 to R66, into and along R66 by passing Gingindlovu, into along R102 to Empangeni, left into and along John Ross Highway to Empangeni "A" Taxi Rank and return.

Return Trip

Route:

From Empangeni "A" Taxi Rank into and along John Ross Highway, right into R102, into and along R66 by passing Gingindlovu, into and along N2, join M4 at Ballito, proceed along M4 to Durban, right into Argyle Road, left into Umgeni Road, right into Leopold Street, right into Warwick Avenue, right into Alice Street, left into Albert Street, into Umgeni Road to Crabbe Street taxi Rank.

Forward Trip

Route:

From Crabbe Street Taxi Rank, into Osborne Street, into First Avenue / Stamfordhill Road into Argyle Road join M4 proceed to N2 at Ballito, into and along N2 to R66, into and along R66 by passing Gingindlovu into and along R102, into and along Tanner Road (Empangeni Rail), to "B" Rank Empangeni Rail and return.

Return Trip

Route:

From "B" Rank Empangeni Rail into and along Tanner Road, into and along R102, into and along R66 by passing Gingindlovu, into N2, join M4 at Ballito, proceed along M4 to Durban, right into Argyle Road, into Umgeni Road, right into Leopold Street, right into Warwick Avenue, right into Alice Street, left into Albert Street, into Umgeni Road to Crabbe Street Taxi rank.



#### 12.9 ROUTE 10.

From approved Taxi Rank in Durban to approved Taxi Rank in Mandini direct and return

Forward Trip

Route:

From Cartwright Flats Taxi Rank into Umgeni Road turn into Argyle Road and join M4 proceed to N2 at Ballito, into and along N2 until R245, into and along R245 via Darnall to R102, into and along R102 to R258 into Mandini, into and along main road Mandini to Amatikulu ranking at the Mandini Taxi Rank and return.

Route

From Mandini Taxi Rank into and along Main Road from Amatikulu, into R258, into and along R102 via Darnall into and along R245, into N2, join M4 at Ballito, proceed along M4 to Durban, right into Argyle Road, left into Umgeni Road, right into Leopold Street, right into Warwick Avenue, right into Alice Street, left into Albert Street to Cartwright Flats Taxi Rank.

#### 12.10 ROUTE 11.

From approved Taxi Ranks in Durban to approved Taxi Rank in Melmoth direct and return

Forward Trip

Route:

From Crabbe Street Taxi Rank, left into Osborne, into First Avenue / Stamfordhill Road into Argyle Road join M4 proceed to N2 at Ballito, into and along N2 to R66, into and along R66 to Melmoth, into and Victoria Street to Melmoth Taxi Rank and return.

Return Trip

Soute.

From Melmoth Taxi Rank into Victoria Street, into and along R66, into and along N2, join M4 at Ballito, proceed along M4 to Durban, right into Argyle Road, left into Umgeni Road, right into Leopold Street, right in to Warwick Avenue, right into Alice Street, left into Albert Street, into Umgeni Road to Crabbe Street Taxi Rank.

#### **12.11** ROUTE 12

From approved Taxi Rank in Durban to approved Taxi Rank in Babanango direct and return

Forward Trip

Route:

From Cartwright Flats Taxi Rank into Umgeni Road turn into Argyle Road and join M4 proceed to N2 at Ballito, into and along the N2 to R66, into and along R66, left into and along R68 to Taxi Rank at Babanango and return.

Return Trip

Route:

From Babanango Taxi Rank into and along R68, into and along R66, into N2, join M4 at Ballito, proceed along M4 to Durban, right into Argyle Road, left into Umgeni Road, right into Leopold Street, right into Warwick Avenue, right into Alice Street, left into Albert Street, to Cartwright Flats Taxi Rank.

#### **12.12** ROUTE 13.

From approved Taxi Ranks in Durban to approved Taxi Ranks in Manguza direct and return

Forward Trip

Route:

From Cartwright Flats Taxi Rank into Umgeni Road turn into Argyle Road and join M4 proceed to N2 at Ballito, into and along N2, into and along R38, into and along R38 by passing Jozini into and along R22 to Kwangwanase, into Main Road Kwangwanase to Kwangwanse Taxi Rank and return.

Return Trip

Route:

From Kwangwanase Taxi Rank into Main Road, into and along R22, into and along R38 passing Jozini, into and along N2, join M4 at Ballito, proceed along M4 to Durban, right into Argyle Street, left into Umgeni Road, right into Leopold Street, right into Warwick Avenue, right into Alice Street, left into Albert Street, to Cartwright Flats Taxi Rank.



GAZETTE LGKZNG13-2017-JUL

**REGION: ALL** 

#### 12.13 ROUTE 14.

From approved Taxi Rank in Durban to approved Taxi Rank in Mtubatuba direct and return

Forward Trip

Route:

From Crabbe Street Taxi Rank, left into Osborne Street into First Avenue / Stamfordhill Road into Argyle Road join M4 proceed to N2 at Ballito, into and along N2 to Bhoboza Road (Mtubatuba) into and along Bhoboza Road, into and along Riverview Road, into and along John Ross Road, into and along Nyathi Road to Mtubatuba Taxi Rank and return.

Return Trip

Route:

From Mtubatuba Taxi Rank, into and along Nyathi Road, into and along John Ross Road, into and along Riverview Road, into and along Bhoboza Road, into and along N2, join M4 at Ballito, proceed along M4 to Durban, right into Argyle Road, left into Umgeni Road, right into Leopold Street, right into Warwick Avenue, right into Alice Street, left into Albert Street, Umgeni Road to Crabbe Street Taxi Rank.

#### **12.14** ROUTE 15

From approved Taxi Rank in Durbanto approved Taxi Rank in Eshowe direct and return

Forward Trip

Route:

From Crabbe Street Taxi Rank, left into Osborne Street into First Avenue / Stamfordhill Road into Argyle Road join M4 proceed to N2 at Ballito, continue along N2 to R66, into and along R66, to Eshowe, into and along John Ross Highway, into Osborne Road to Eshowe Taxi Rank and return.

Return Trip

Route:

From Eshowe Taxi Rank into Osborne Road, into and along John Ross Highway, into and along R66, into and along N2, join M4 at Ballito, proceed along M4 to Durban, right into Argyle Road, left into Umgeni Road, right into Leopold Street, right into Warwick Avenue, right into Alice Street, left into Albert Street, Umgeni Road to Crabbe Street Taxi Rank.

#### **12.15** ROUTE 16

From approved Taxi Rank in Durban to approved Taxi Rank in Mkuze direct and return

Forward Trip

Sonte.

From Cartwright Flats Taxi Rank into Umgeni Road turn into Argyle Road and join M4 proceed to N2 at Ballito, into and along N2 right into Mkuze Main Road, into Eagle Avenue to Mkuze Taxi Rank and return.

Return Trip

Route:

From Mkuze Taxi Rank into Eagle Avenue, into Main Road, into and along N2, join M4 at Ballito, proceed along M4 to Durban, right into Argyle Road, left into Umgeni Road, right into Leopold Street, right into Warwick Avenue, right into Alice Street, left into Albert Street to Cartwright Flats Taxi Rank.

#### **12.16** ROUTE 17

From approved Taxi Rank in Durban to approved Taxi Rank in Stanger direct and re turn

Forward Trip

Route:

From Cartwright Flats Taxi Rank into Umgeni Road turn into Argyle Road and join M4, into and along M4, into R214 via Umhlali, join R102 via Shakaskraal turn into Chief Albert Luthuli Street into Balcombe Road to Kwa Dukuza/Stanger Taxi Rank and return.

Return Trip

Route:

From KwaDukuza / Stanger Taxi Rank into Balcombe Road, into Chief Albert Luthuli Street, join the R102 via Shakaskraal, into R214 via Umhlali, into and along M4 to Durban, into Argyle Road, left into Umgeni Road, right into Leopold Street, right into Warwick Avenue, right into Alice Street left into Albert Street, into Cartwright Flats Taxi Rank.



#### 12.17 ROUTE 18.

From approved Taxi Ranks in Durban to approved Taxi Ranks in Pongola direct and return

Forward Trip

Route:

From Cartwright Flats Taxi Rank, into Umgeni Road, into Argyle Road join M4 proceed to N2 at Ballito, into and along N2 to Pongola, turning into Pongola Taxi Rank and return.

Return Trip

Route:

From Pongola Taxi Rank, into and along N2, join M4 at Ballito, proceed along M4 to Durban, right into Argyle Road, left into Umgeni Road, right into Leopold Street, right into Warwick Avenue, right into Alice Street left into Albert Street, into Cartwright Flats Taxi Rank.

#### **12.18** ROUTE 19.

From approved Taxi Rank in Durban to approved Taxi Rank in Nongoma

Forward Trip

Route:

From Crabbe Street Taxi Rank left into Osborne Street, into First Avenue / Stamfordhill Road into Argyle Road and join M4 proceed to N2 at Ballito, into and along N2 to R66, into and along R66 by passing Eshowe, into and along R34, turn to R66 to Nongoma by passing Ulundi to Nongoma Taxi Rank and return.

Return Trip

Route:

From Nongoma Taxi Rank, turn into R66 by passing Ulundi, into and along R34, into and along R66 by passing Eshowe, into and along N2, join M4 at Ballito, proceed along M4 to Durban, right into Argyle Road, left into Umgeni Road, right into Leopold Street, right into Warwick Avenue, right into Alice Street, left into Albert Street, Umgeni Road, to Crabbe Street Taxi Rank.

#### 12.19 ROUTE 20.

From approved Taxi Rank in Durban to approved Taxi Rank in Hlabisa direct and return

Forward Trip

Route:

From Crabbe Street Taxi Rank left into Osborne Street, into First Avenue / Stamfordhill Road into Argyle Road join M4 proceed to N2 at Ballito, into and along N2 to R618 at Mtubatuba, into and along R618 to Taxi Rank at Hlabisa and return.

Return Trip

Route:

From Hlabisa Taxi Rank into and along R618, into and along N2, join M4 at Ballito, proceed along M4 to Durban, right into Argyle Road, left into Umgeni Road, right into Leopold Street, right into Warwick Avenue, right into Alice Street, left into Albert Street, Umgeni Road to Crabbe Street Taxi Rank.



## 12.20 ROUTE 21

From approved Taxi Rank in Durban to approved Taxi Rank in Vryheid direct and return

#### Forward Trip

Route:

From Crabbe Street Taxi Rank left into Osborne Street, into First Avenue, Stamfordhill Road join M4 proceed to N2 at Ballito into and along N2, to R66 via Gingindlovu into and along R34 via Melmoth and continue to Vryheid East on R34 join Stretch Street and turn at Bocret Street to Vryheid Taxi Rank and return.

#### Return Trip

Route:

From Vryheid Taxi Rank into Bocret Street, into Stretch Street, into R34 West, into and along R34 via Melmoth, into and along R66 via Gingindlovu, into and along N2, join M4 at Ballito, proceed along M4 to Durban, right into Argyle Road, left into Umgeni Road, right into Leopold Street, right into Warwick Avenue, right into Alice Street, left into Albert Street, Umgeni Road to Crabbe Street Taxi Rank.

#### **NB: RETURN JOURNEY**

The return trip is the forward trip in reverse save and except where one way streets in city areas do not allow this whereupon the route shall be as close as possible to that of the forward trip and as prescribed by the relevant Local Authority.

#### **12.21** ROUTE 2B.

From approved Taxi Rank in Durban to Wanderers Street, Johannesburg to Park City Taxi Rank No. 2 direct and return

# Forward Trip

Route:

From Crabbe Street / Osborne Street Taxi Rank into First Avenue, Epsome Road, Umgeni Road, Leopold Street, into and along N3 by passing Pietermartizburg, Harrismith to M2 West Johannesburg, into and along Harrow Road, Anderson Street, Troy Street, Plain Street, Wanderers Street, to Wanderers Street Taxi Rank Johannesburg and return.

# Return Trip

Route:

From Wanderers Street Taxi Rank into Plain Street, Troy Street, Anderson Street, into and along Harrow Road, into and along M2 East, into and along N3 passing Harrismith, and Pietermaritzburg to Durban, into Old Dutch Road, Alice Street, left into Albert Street, Umgeni Road into Crabbe Street / Osborne Street Taxi Rank.

Alternatively via Pinetown on return trips to Durban (Drop passengers only):

From Johannesburg...to N3 into and along M13 to Pinetown into and along Old Main Road right into Crompton Street to M13, join N3 at Paradise Valley into and along N3 to Durban, into Old Dutch Road, Alice Street left into Albert Street, Umgeni Road to Crabbe Street / Osborne Street Taxi Rank.

No passengers to be picked up in Pinetown.



## **12.22** ROUTE 3B.

From approved Taxi Rank in Durban to approved Taxi Rank in Qwagwa direct and return

#### Forward Trip

Route:

From Cartwright Flats Taxi Rank into and along Umgeni Road, into and along Leopold Street, into and along N3 to Harrismith from Harrismith along R712, into and along R57 to Phuthaditjaba into and along Mampoi Street to Qwagwa Taxi Rank and return.

Alternatively ...into and along N3 to R74, into and along R74, to R712, into and along R712, into and along R57 to Phuthaditjaba, Mampoi Street to Qwagwa Taxi Rank and return.

# Return Trip

Route

From Qwaqwa Taxi Rank into and along Mampoi Street, into and along R57, into and along R712 to Harrismith, into and along N3 to Durban, into Old Dutch Road, Alice Street, left into Albert Street, into Cartwright Flats Taxi Rank.

Alternatively via Pinetown on return trips to Durban (Drop passengers only):

From Qwaqwa Taxi Rank...to N3 into and along M13 to Pinetown into and along Old Main Road right into Crompton Street to M13, join N3 at Paradise Valley into and along N3 to Durban into Old Dutch Road, Alice Street left into Albert Street to Cartwright Flats Taxi Rank.

No passengers to be picked up in Pinetown.

# **12.23** ROUTE 4B.

From approved Taxi Rank in Durban to approved Taxi Rank in Welkom direct and return

## Forward Trip

Route:

From Cartwright Flats Taxi Rank into and along Umgeni Road, right into and along Leopold Street into and along N3 to Harrismith, into and along N5 via Bethlehem, Senekal, into and along R70 via Ventersberg, into and along R73 via Virginia into and along Power Road to Constantia / Mothusi Road to Taxi Rank in Welkom and return.

# Return Trip

Route:

From Welkom Taxi Rank into Constantia / Mothusi Road, into and along Power Road, into and along R73 via Virginia, into and along R70 via Ventersberg, into and along N5 via Senekal and Bethlehem, into Harrismith, into and along N3 to Durban, into Old Dutch Road, Alice Street, left into Albert Street, into Cartwright Flats Taxi Rank.

Alternatively via Pinetown on return trips to Durban (Drop passengers only):

From Welkom...to N3 into and along M13 to Pinetown into and along Old Main Road right into Crompton Street to M13, join N3 at Paradise Valley into and along N3 to Durban into Old Dutch Road, Alice Street to Cartwright Flats Taxi Rank.

No passengers to be picked up in Pinetown.

## **NB: RETURN JOURNEY**

The return trip is the forward trip in reverse save and except where one way streets in city areas do not allow this whereupon the route shall be as close as possible to that of the forward trip and as prescribed by the relevant Local Authority.



REGION: ALL

# 12.24 ROUTE 8

Fom approved Taxi Rank in Durban to approved Taxi Rank in Gingindlovu direct and return

Forward Trip

Route:

From Crabbe Street Taxi Rank, into Osborne Street, into First Avenue/Stamfordhill Road into Argyle Road join M4 proceed to N2 at Ballito, proceed along the N2 to R258, into and along R258, into and along road R102 to Main Street, Gingindlovu, continue along Main Street to Gingindlovu Taxi Rank and return.

Return Trip

Route:

From Gingindlovu Taxi Rank into Main Street, into and along R258, into N2, join M4 at Ballito, proceed along M4 to Durban, right into Argyle Road, left into Umgeni Road, right into Leopold Street, right into Warwick Avenue, right into Alice Street, left into Albert Street, into Umgeni Road to Crabbe Street Taxi Rank.



**GAZETTE** 

LGKZNG13-2017-JUL

**REGION: ALL** 

1) Application Number: APP0090007

 Applicant: S GCABA ID NO. 3901150293088

Association: DURBAN LONG DISTANCE TAXI

**ASSOCIATION** 

5) Existing Licence Holder: NOT APPLICABLE

**ID NO. NOT APPLICABLE** 

2) Gazette Number: LGKZNG13-2017-JUL

4) Applicant Address:
32 UMNGENI RD
273 UMNGENU CENTRE
DURBAN, KWA ZULU NATAL
4001

6) Existing Licence Holder Address:

NOT APPLICABLE

7) Type of application: NEW OPERATING LICENCE

9) Vehicle Type: MINIBUS

11) Region: DURBAN CENTRAL

8) Operating Licence Number: LKNKZN017503

**10)** 1 X 15 (SEATED) + 0 (STANDING)

**12.1** ROUTE 4.

From approved Taxi Ranks in Durban to approved Taxi Ranks in Mahlabathini direct and return

Forward Trip

Route:

From Crabbe Street Taxi Rank, into Osborne Street, into First Avenue / Stamfordhill Road into Argyle Road and join M4 proceed to N2 at Ballito, into and along N2 to R66, into and along R66 by passing Eshowe, into and along R34, right into and along R66 to Ulundi, into Princess Magogo Street to Ulundi Taxi Rank and return.

Return Trip

Route:

From Ulundi Taxi Rank into Princess Mgogo Street, into and along R66, into and along R34, into and along R66 by passing Eshowe, into and along N2, join M4 at Ballito, proceed along M4 to Durban, right into Argyle Road, left into Umgeni Road, right into Leopold Street, right into Warwick Avenue, right into Alice Street, left into Albert Street, into Umgeni Road to Crabbe Street Taxi Rank.

12.2 ROUTE 2.

From approved Taxi Rank in Durban to approved Taxi Rank in Kranskop direct and return

Forward Trip

Route:

From Cartwright Flats Taxi Rank into Umgeni Road turn into Argyle Road and join M4 proceed to N2 at Ballito, proceed along N2 into and along R74 by passing Stanger to Kranskop, right into Main Road Kranskop to Kranskop Taxi Rank and return.

Return Trip

Route:

From Kranskop Taxi Rank, into Main Road, into and along R74 by passing Stanger, into and along N2, join M4 at Ballito, proceed along M4 to Durban, right into Argyle Road, left into Umgeni Road, right into Leopold Street, right into Warwick Avenue, right into Alice Street, left into Albert Street to Cartwright Flats Taxi Rank.



## 12.3 DURBAN LONG DISTANCE TAXI ASSOCIATION

SCHEDULE "A"

**Provincial Routes** 

ROUTE 1

1. From approved Taxi Rank in Durban to Approved Taxi Rank in Dundee direct and return

Forward trip

Route:

From Crabbe Street Taxi Rank, into Osborne Street, into First Avenue join Epsome Road, Umgeni Road into Leopold Street join N3 and proceed along N3 to R103 at Colenso, along R103 join N11 proceed to R692 to Dundee into and along R68 into Dundee and turn to Victoria Street Taxi Rank in Dundee and return.

Return Trip

Route:

From Victoria Street Taxi Rank into and along R68, into and along R692, into and along N11, into and along R103, join N3 at Colenso, into and along N3 to Durban, Old Dutch Road, Alice Street, left into Albert Street, Umgeni Road to Crabbe Street Taxi Rank.

#### **12.4** ROUTE3

From approved Taxi Rank in Durban to approved Taxi Rank in Richardsbay direct and return

Forward Trip

Route:

From Crabbe Street Taxi Rank, into Osborne Street, into First Avenue / Stamfordhill Road into Argyle Road join M4 proceed to N2 at Ballito, into and along N2 to R34, into and along R34 (John Ross Highway), into and along Bullion Road, into Kruger Rand Road to Richardsbay Taxi Rank and return.

Return Trip

Route:

From Richardsbay Taxi Rank, into Kruger Rand road, into and along Bullion road, along R34 (John Ross Highway), into and along N2, join M4 at Ballito, proceed along M4 to Durban, right into Argyle Road, left into Umgeni road, right into Leopold Street, right into Warwick avenue, right into Alice Street, left into Albert Street, into Umgeni Road into Crabbe Street Taxi Rank.

# **12.5** ROUTE 5.

From approved Taxi Ranks in Durban to approved Taxi Ranks in Hluhluwe direct and return

Forward Trip

Route:

From Crabbe Street Taxi Rank, into Osborne Street, into First Avenue / Stamfordhill Road into Argyle Road join M4 proceed to N2 at Ballito, into and along N2 to R22 at Hluhluwe into and along R22, to Main Road Hluluwe, into Hluluwe Taxi Rank and return.

Return Trip

Route:

From Hluluwe Taxi Rank, into Main Road, into and along R22, into and along N2, join M4 at Ballito, proceed along M4 to Durban, right into Argyle Road, left into Umgeni Road, right into Leopold Street, right into Warwick Avenue, right into Alice Street, left into Albert Street, into Umgeni Road to Crabbe Street Taxi Rank



## **12.6** ROUTE 6.

From approved Taxi Ranks in Durban to approved Taxi Ranks in Newcastle direct and return

Forward Trip

Route:

From Crabbe Street Taxi Rank, into Osborne Street, into First Avenue into Epsome Road and turn into Leopold Street, into and along N3 and proceed to R103 at Colenso into and along R103, into and along N11 to Newcastle, turn into Allen Street, into Kirkland Street, Voortrekker Street to Newcastle Taxi Rank and return.

Return Trip

Route:

From Newcastle Taxi Rank into Voortrekker Street, into Kirkland Street, into Allen Street, into and along N11, into and along R103, join N3 at Colenso, into and along N3 to Durban, into Old Dutch Road, Alice Street

#### **12.7** ROUTE 7

From approved Taxi Rank in Durban to approved Taxi Rank in Ladysmtih direct and return

Forward Trip

Route:

From Crabbe Street Taxi Rank, into Osborne Street into First Avenue, join Epsome Road, Umgeni Road into Leopold Street join N3 and proceed along N3, from N3 onto R103 at Colenso join N11 into Ladysmith and turn at Queen Street to Ladysmith Taxi Rank and return.

Return Trip

Route:

From Ladysmith Taxi Rank into Queen Street, into N11, into and along R103, join N3 at Colenso, into and along N3 to Durban, into Old Dutch Road, Alice Street, left into Albert Street, Umgeni Road to Crabbe Street Taxi Rank.

## **12.8** ROUTE8

From approved Taxi Rank in Durban to approved Taxi Rank in Gingindlovu direct and return

Forward Trip

Route:

From Crabbe Street Taxi Rank, into Osborne Street, into First Avenue / Stamfordhill Road into Argyle Road join M4 proceed to N2 at Ballito, proceed along the N2 to R258, into and along R258, into and along road R102 to Main Street, Gingindlovu, continue along Main Street to Gingindlovu Taxi Rank and return.

Return Trip

Route:

From Gingindlovu Taxi Rank into Main Street, into and along R102, into and along R258, into N2, join M4 at Ballito, proceed along M4 to Durban, right into Argyle Road, left into Umgeni Road, right into Leopold Street, right into Warwick Avenue, right into Alice Street, left into Albert Street, into Umgeni Road to Crabbe Street Taxi Rank.



## 12.9 ROUTE 9

From approved Taxi Rank in Durban to approved Taxi Ranks in Empangeni direct and return

#### Forward Trip

Route:

From Crabbe Street Taxi Rank, into Osborne Street, into First Avenue / Stamfordhill Road into Argyle Road join M4 proceed to N2 at Ballito, into and along N2 to R66, into and along R66 by passing Gingindlovu, into along R102 to Empangeni, left into and along John Ross Highway to Empangeni "A" Taxi Rank and return.

#### Return Trip

Route:

From Empangeni "A" Taxi Rank into and along John Ross Highway, right into R102, into and along R66 by passing Gingindlovu, into and along N2, join M4 at Ballito, proceed along M4 to Durban, right into Argyle Road, left into Umgeni Road, right into Leopold Street, right into Warwick Avenue, right into Alice Street, left into Albert Street, into Umgeni Road to Crabbe Street taxi Rank.

#### Forward Trip

Route:

From Crabbe Street Taxi Rank, into Osborne Street, into First Avenue / Stamfordhill Road into Argyle Road join M4 proceed to N2 at Ballito, into and along N2 to R66, into and along R66 by passing Gingindlovu into and along R102, into and along Tanner Road (Empangeni Rail), to "B" Rank Empangeni Rail and return.

#### Return Trip

Route:

From "B" Rank Empangeni Rail into and along Tanner Road, into and along R102, into and along R66 by passing Gingindlovu, into N2, join M4 at Ballito, proceed along M4 to Durban, right into Argyle Road, into Umgeni Road, right into Leopold Street, right into Warwick Avenue, right into Alice Street, left into Albert Street, into Umgeni Road to Crabbe Street Taxi rank.

# **12.10** ROUTE 10.

From approved Taxi Rank in Durban to approved Taxi Rank in Mandini direct and return

# Forward Trip

Route:

From Cartwright Flats Taxi Rank into Umgeni Road turn into Argyle Road and join M4 proceed to N2 at Ballito, into and along N2 until R245, into and along R245 via Darnall to R102, into and along R102 to R258 into Mandini, into and along main road Mandini to Amatikulu ranking at the Mandini Taxi Rank and return.

Return Trip

Route:

From Mandini Taxi Rank into and along Main Road from Amatikulu, into R258, into and along R102 via Darnall into and along R245, into N2, join M4 at Ballito, proceed along M4 to Durban, right into Argyle Road, left into Umgeni Road, right into Leopold Street, right into Warwick Avenue, right into Alice Street, left into Albert Street to Cartwright Flats Taxi Rank.

# 12.11 ROUTE 11.

From approved Taxi Ranks in Durban to approved Taxi Rank in Melmoth direct and return

## Forward Trip

Route:

From Crabbe Street Taxi Rank, left into Osborne, into First Avenue / Stamfordhill Road into Argyle Road join M4 proceed to N2 at Ballito, into and along N2 to R66, into and along R66 to Melmoth, into and Victoria Street to Melmoth Taxi Rank and return.

# Return Trip

Route:

From Melmoth Taxi Rank into Victoria Street, into and along R66, into and along N2, join M4 at Ballito, proceed along M4 to Durban, right into Argyle Road, left into Umgeni Road, right into Leopold Street, right in to Warwick Avenue, right into Alice Street, left into Albert Street, into Umgeni Road to Crabbe Street Taxi Rank.



## **12.12** ROUTE 12

From approved Taxi Rank in Durban to approved Taxi Rank in Babanango direct and return

Forward Trip

Route:

From Cartwright Flats Taxi Rank into Umgeni Road turn into Argyle Road and join M4 proceed to N2 at Ballito, into and along the N2 to R66, into and along R66, left into and along R68 to Taxi Rank at Babanango and return.

Return Trip

Route:

From Babanango Taxi Rank into and along R68, into and along R66, into N2, join M4 at Ballito, proceed along M4 to Durban, right into Argyle Road, left into Umgeni Road, right into Leopold Street, right into Warwick Avenue, right into Alice Street, left into Albert Street, to Cartwright Flats Taxi Rank.

## **12.13** ROUTE 13.

From approved Taxi Ranks in Durban to approved Taxi Ranks in Manguza direct and return

Forward Trip

Route:

From Cartwright Flats Taxi Rank into Umgeni Road turn into Argyle Road and join M4 proceed to N2 at Ballito, into and along N2, into and along R38, into and along R38 by passing Jozini into and along R22 to Kwangwanase, into Main Road Kwangwanase to Kwangwanse Taxi Rank and return.

Return Trip

Route:

From Kwangwanase Taxi Rank into Main Road, into and along R22, into and along R38 passing Jozini, into and along N2, join M4 at Ballito, proceed along M4 to Durban, right into Argyle Street, left into Umgeni Road, right into Leopold Street, right into Warwick Avenue, right into Alice Street, left into Albert Street, to Cartwright Flats Taxi Rank.

# **12.14** ROUTE 14.

From approved Taxi Rank in Durban to approved Taxi Rank in Mtubatuba direct and return

Forward Trip

Route:

From Crabbe Street Taxi Rank, left into Osborne Street into First Avenue / Stamfordhill Road into Argyle Road join M4 proceed to N2 at Ballito, into and along N2 to Bhoboza Road (Mtubatuba) into and along Bhoboza Road, into and along Riverview Road, into and along John Ross Road, into and along Nyathi Road to Mtubatuba Taxi Rank and return.

Return Trip

Route:

From Mtubatuba Taxi Rank, into and along Nyathi Road, into and along John Ross Road, into and along Riverview Road, into and along Bhoboza Road, into and along N2, join M4 at Ballito, proceed along M4 to Durban, right into Argyle Road, left into Umgeni Road, right into Leopold Street, right into Warwick Avenue, right into Alice Street, left into Albert Street, Umgeni Road to Crabbe Street Taxi Rank.



## 12.15 ROUTE 15

From approved Taxi Rank in Durbanto approved Taxi Rank in Eshowe direct and return

Forward Trip

Route:

From Crabbe Street Taxi Rank, left into Osborne Street into First Avenue / Stamfordhill Road into Argyle Road join M4 proceed to N2 at Ballito, continue along N2 to R66, into and along R66, to Eshowe, into and along John Ross Highway, into Osborne Road to Eshowe Taxi Rank and return.

Return Trip

Route:

From Eshowe Taxi Rank into Osborne Road, into and along John Ross Highway, into and along R66, into and along N2, join M4 at Ballito, proceed along M4 to Durban, right into Argyle Road, left into Umgeni Road, right into Leopold Street, right into Warwick Avenue, right into Alice Street, left into Albert Street, Umgeni Road to Crabbe Street Taxi Rank.

#### **12.16** ROUTE 16

From approved Taxi Rank in Durban to approved Taxi Rank in Mkuze direct and return

Forward Trip

Route

From Cartwright Flats Taxi Rank into Umgeni Road turn into Argyle Road and join M4 proceed to N2 at Ballito, into and along N2 right into Mkuze Main Road, into Eagle Avenue to Mkuze Taxi Rank and return.

Return Trip

Route

From Mkuze Taxi Rank into Eagle Avenue, into Main Road, into and along N2, join M4 at Ballito, proceed along M4 to Durban, right into Argyle Road, left into Umgeni Road, right into Leopold Street, right into Warwick Avenue, right into Alice Street, left into Albert Street to Cartwright Flats Taxi Rank.

## 12.17 ROUTE 17.

From approved Taxi Rank in Durban to approved Taxi Rank in Stanger direct and re turn

Forward Trip

Route

From Cartwright Flats Taxi Rank into Umgeni Road turn into Argyle Road and join M4, into and along M4, into R214 via Umhlali, join R102 via Shakaskraal turn into Chief Albert Luthuli Street into Balcombe Road to Kwa Dukuza/Stanger Taxi Rank and return.

Return Trip

Route:

From KwaDukuza / Stanger Taxi Rank into Balcombe Road, into Chief Albert Luthuli Street, join the R102 via Shakaskraal, into R214 via Umhlali, into and along M4 to Durban, into Argyle Road, left into Umgeni Road, right into Leopold Street, right into Warwick Avenue, right into Alice Street left into Albert Street, into Cartwright Flats Taxi Rank.

## **12.18** ROUTE 18.

From approved Taxi Ranks in Durban to approved Taxi Ranks in Pongola direct and return

Forward Trip

Route:

From Cartwright Flats Taxi Rank, into Umgeni Road, into Argyle Road join M4 proceed to N2 at Ballito, into and along N2 to Pongola, turning into Pongola Taxi Rank and return.

Return Trip

Route:

From Pongola Taxi Rank, into and along N2, join M4 at Ballito, proceed along M4 to Durban, right into Argyle Road, left into Umgeni Road, right into Leopold Street, right into Warwick Avenue, right into Alice Street left into Albert Street, into Cartwright Flats Taxi Rank.



## 12.19 ROUTE 19.

From approved Taxi Rank in Durban to approved Taxi Rank in Nongoma

#### Forward Trip

Route:

From Crabbe Street Taxi Rank left into Osborne Street, into First Avenue / Stamfordhill Road into Argyle Road and join M4 proceed to N2 at Ballito, into and along N2 to R66, into and along R66 by passing Eshowe, into and along R34, turn to R66 to Nongoma by passing Ulundi to Nongoma Taxi Rank and return.

#### Return Trip

Route:

From Nongoma Taxi Rank, turn into R66 by passing Ulundi, into and along R34, into and along R66 by passing Eshowe, into and along N2, join M4 at Ballito, proceed along M4 to Durban, right into Argyle Road, left into Umgeni Road, right into Leopold Street, right into Warwick Avenue, right into Alice Street, left into Albert Street, Umgeni Road, to Crabbe Street Taxi Rank.

#### **12.20** ROUTE 20.

From approved Taxi Rank in Durban to approved Taxi Rank in Hlabisa direct and return

#### Forward Trip

Route

From Crabbe Street Taxi Rank left into Osborne Street, into First Avenue / Stamfordhill Road into Argyle Road join M4 proceed to N2 at Ballito, into and along N2 to R618 at Mtubatuba, into and along R618 to Taxi Rank at Hlabisa and return.

#### Return Trip

Route:

From Hlabisa Taxi Rank into and along R618, into and along N2, join M4 at Ballito, proceed along M4 to Durban, right into Argyle Road, left into Umgeni Road, right into Leopold Street, right into Warwick Avenue, right into Alice Street, left into Albert Street, Umgeni Road to Crabbe Street Taxi Rank.

# **12.21** ROUTE 21.

From approved Taxi Rank in Durban to approved Taxi Rank in Vryheid direct and return

# Forward Trip

Route:

From Crabbe Street Taxi Rank left into Osborne Street, into First Avenue, Stamfordhill Road join M4 proceed to N2 at Ballito into and along N2, to R66 via Gingindlovu into and along R34 via Melmoth and continue to Vryheid East on R34 join Stretch Street and turn at Bocret Street to Vryheid Taxi Rank and return.

## Return Trip

Route:

From Vryheid Taxi Rank into Bocret Street, into Stretch Street, into R34 West, into and along R34 via Melmoth, into and along R66 via Gingindlovu, into and along N2, join M4 at Ballito, proceed along M4 to Durban, right into Argyle Road, left into Umgeni Road, right into Leopold Street, right into Warwick Avenue, right into Alice Street, left into Albert Street, Umgeni Road to Crabbe Street Taxi Rank.

## **NB: RETURN JOURNEY**

The return trip is the forward trip in reverse save and except where one way streets in city areas do not allow this whereupon the route shall be as close as possible to that of the forward trip and as prescribed by the relevant Local Authority.



**REGION: ALL** 

## **12.22** | SCHEDULE "B"

Inter -Provincial Routes

#### **ROUTF 1B**

From approved Taxi Rank in Durban to approved Taxi Rank in Ficksburg direct and return

## Forward Trip

Route:

From Cartwright Flats taxi rank into and along Umgeni Road right into and along Leopold Street into and along N3 to Harrismith into and along R712, into and along R711 via Fouriesberg, into and along R26 to Ficksburg, into Mc Cabe Street, into and along Toorn Street to Taxi Rank in Ficksburg and return

#### Return Trip

Route:

From Ficksburg Taxi Rank into and along Toorn Street, into McCabe Street into and along R26, into and along R711 via Ficksburg, into and along R712 to Harrismith into and along N3 to Durban, into Old Dutch Road, Alice Street, left into Albert Street, into Cartwright Flats Taxi Rank.

Alternatively via Pinetown on return trips to Durban (Drop passengers only):

From Ficksburg Taxi Rank...to N3 into and along M13 to Pinetown into and along Old Main Road right into Crompton Street to M13, join N3 at Paradise Valley into and along N3 to Durban, into Old Dutch Road, Alice Street left into Albert Street to Cartwright Flats Taxi Rank.

No passengers to be picked up in Pinetown.

# 12.23 ROUTE 2B.

From approved Taxi Rank in Durban to Wanderers Street, Johannesburg to Park City Taxi Rank No. 2 direct and return

# Forward Trip

Route

From Crabbe Street / Osborne Street Taxi Rank into First Avenue, Epsome Road, Umgeni Road, Leopold Street, into and along N3 by passing Pietermartizburg, Harrismith to M2 West Johannesburg, into and along Harrow Road, Anderson Street, Troy Street, Plain Street, Wanderers Street, to Wanderers Street Taxi Rank Johannesburg and return.

# Return Trip

Route:

From Wanderers Street Taxi Rank into Plain Street, Troy Street, Anderson Street, into and along Harrow Road, into and along M2 East, into and along N3 passing Harrismith, and Pietermaritzburg to Durban, into Old Dutch Road, Alice Street, left into Albert Street, Umgeni Road into Crabbe Street / Osborne Street Taxi Rank.

Alternatively via Pinetown on return trips to Durban (Drop passengers only):

From Johannesburg...to N3 into and along M13 to Pinetown into and along Old Main Road right into Crompton Street to M13, join N3 at Paradise Valley into and along N3 to Durban, into Old Dutch Road, Alice Street left into Albert Street, Umgeni Road to Crabbe Street / Osborne Street Taxi Rank. No passengers to be picked up in Pinetown.



## 12.24 ROUTE 3B.

From approved Taxi Rank in Durban to approved Taxi Rank in Qwagwa direct and return

Forward Trip

Route:

From Cartwright Flats Taxi Rank into and along Umgeni Road, into and along Leopold Street, into and along N3 to Harrismith from Harrismith along R712, into and along R57 to Phuthaditjaba into and along Mampoi Street to Qwagwa Taxi Rank and return.

Alternatively ...into and along N3 to R74, into and along R74, to R712, into and along R712, into and along R57 to Phuthaditjaba, Mampoi Street to Qwagwa Taxi Rank and return.

Return Trip

Route

From Qwaqwa Taxi Rank into and along Mampoi Street, into and along R57, into and along R712 to Harrismith, into and along N3 to Durban, into Old Dutch Road, Alice Street, left into Albert Street, into Cartwright Flats Taxi Rank.

Alternatively via Pinetown on return trips to Durban (Drop passengers only):

From Qwaqwa Taxi Rank...to N3 into and along M13 to Pinetown into and along Old Main Road right into Crompton Street to M13, join N3 at Paradise Valley into and along N3 to Durban into Old Dutch Road, Alice Street left into Albert Street to Cartwright Flats Taxi Rank.

No passengers to be picked up in Pinetown.

# **12.25** ROUTE 4B.

From approved Taxi Rank in Durban to approved Taxi Rank in Welkom direct and return

Forward Trip

Route:

From Cartwright Flats Taxi Rank into and along Umgeni Road, right into and along Leopold Street into and along N3 to Harrismith, into and along N5 via Bethlehem, Senekal, into and along R70 via Ventersberg, into and along R73 via Virginia into and along Power Road to Constantia / Mothusi Road to Taxi Rank in Welkom and return.

Return Trip

Route:

From Welkom Taxi Rank into Constantia / Mothusi Road, into and along Power Road, into and along R73 via Virginia, into and along R70 via Ventersberg, into and along N5 via Senekal and Bethlehem, into Harrismith, into and along N3 to Durban, into Old Dutch Road, Alice Street, left into Albert Street, into Cartwright Flats Taxi Rank.

Alternatively via Pinetown on return trips to Durban (Drop passengers only):

From Welkom...to N3 into and along M13 to Pinetown into and along Old Main Road right into Crompton Street to M13, join N3 at Paradise Valley into and along N3 to Durban into Old Dutch Road, Alice Street to Cartwright Flats Taxi Rank.

No passengers to be picked up in Pinetown.

**NB: RETURN JOURNEY** 

The return trip is the forward trip in reverse save and except where one way streets in city areas do not allow this whereupon the route shall be as close as possible to that of the forward trip and as prescribed by the relevant Local Authority.



REGION: ALL

1) Application Number: APP0090013

 Applicant: S GCABA ID NO. 3901150293088

Association: DURBAN LONG DISTANCE TAXI

ASSOCIATION

5) Existing Licence Holder: NOT APPLICABLE

**ID NO.** NOT APPLICABLE

2) Gazette Number: LGKZNG13-2017-JUL

4) Applicant Address: 32 UMNGENI RD 273 UMNGENU CENTRE DURBAN, KWA ZULU NATAL 4001

6) Existing Licence Holder Address:

NOT APPLICABLE

7) Type of application: NEW OPERATING LICENCE 8) Operating Licence Number: LKNKZN017499

9) Vehicle Type: MINIBUS TAXI 10) 1 X 9-16 (SEATED) + 0 (STANDING)

11) Region: DURBAN CENTRAL

**12.1** ROUTE 4

From approved Taxi Ranks in Durban to approved Taxi Ranks in Mahlabathini direct and return

Forward Trip

Route:

From Crabbe Street Taxi Rank, into Osborne Street, into First Avenue / Stamfordhill Road into Argyle Road and join M4 proceed to N2 at Ballito, into and along N2 to R66, into and along R66 by passing Eshowe, into and along R34, right into and along R66 to Ulundi, into Princess Magogo Street to Ulundi Taxi Rank and return.

Return Trip

Route:

From Ulundi Taxi Rank into Princess Mgogo Street, into and along R66, into and along R34, into and along R66 by passing Eshowe, into and along N2, join M4 at Ballito, proceed along M4 to Durban, right into Argyle Road, left into Umgeni Road, right into Leopold Street, right into Warwick Avenue, right into Alice Street, left into Albert Street, into Umgeni Road to Crabbe Street Taxi Rank.

12.2 ROUTE 2.

From approved Taxi Rank in Durban to approved Taxi Rank in Kranskop direct and return

Forward Trip

Route:

From Cartwright Flats Taxi Rank into Umgeni Road turn into Argyle Road and join M4 proceed to N2 at Ballito, proceed along N2 into and along R74 by passing Stanger to Kranskop, right into Main Road Kranskop to Kranskop Taxi Rank and return.

Return Trip

Route:

From Kranskop Taxi Rank, into Main Road, into and along R74 by passing Stanger, into and along N2, join M4 at Ballito, proceed along M4 to Durban, right into Argyle Road, left into Umgeni Road, right into Leopold Street, right into Warwick Avenue, right into Alice Street, left into Albert Street to Cartwright Flats Taxi Rank.



## 12.3 DURBAN LONG DISTANCE TAXI ASSOCIATION

SCHEDULE "A"

Provincial Routes

**ROUTE 1** 

1. From approved Taxi Rank in Durban to Approved Taxi Rank in Dundee direct and return

Forward trip

Route:

From Crabbe Street Taxi Rank, into Osborne Street, into First Avenue join Epsome Road, Umgeni Road into Leopold Street join N3 and proceed along N3 to R103 at Colenso, along R103 join N11 proceed to R692 to Dundee into and along R68 into Dundee and turn to Victoria Street Taxi Rank in Dundee and return.

Return Trip

Route:

From Victoria Street Taxi Rank into and along R68, into and along R692, into and along N11, into and along R103, join N3 at Colenso, into and along N3 to Durban, Old Dutch Road, Alice Street, left into Albert Street, Umgeni Road to Crabbe Street Taxi Rank.

#### **12.4** ROUTE3

From approved Taxi Rank in Durban to approved Taxi Rank in Richardsbay direct and return

Forward Trip

Route:

From Crabbe Street Taxi Rank, into Osborne Street, into First Avenue / Stamfordhill Road into Argyle Road join M4 proceed to N2 at Ballito, into and along N2 to R34, into and along R34 (John Ross Highway), into and along Bullion Road, into Kruger Rand Road to Richardsbay Taxi Rank and return.

Return Trip

Route:

From Richardsbay Taxi Rank, into Kruger Rand road, into and along Bullion road, along R34 (John Ross Highway), into and along N2, join M4 at Ballito, proceed along M4 to Durban, right into Argyle Road, left into Umgeni road, right into Leopold Street, right into Warwick avenue, right into Alice Street, left into Albert Street, into Umgeni Road into Crabbe Street Taxi Rank.

# 12.5 ROUTE 5.

From approved Taxi Ranks in Durban to approved Taxi Ranks in Hluhluwe direct and return

Forward Trip

Route:

From Crabbe Street Taxi Rank, into Osborne Street, into First Avenue / Stamfordhill Road into Argyle Road join M4 proceed to N2 at Ballito, into and along N2 to R22 at Hluhluwe into and along R22, to Main Road Hluluwe, into Hluluwe Taxi Rank and return.

Return Trip

Route:

From Hluluwe Taxi Rank, into Main Road, into and along R22, into and along N2, join M4 at Ballito, proceed along M4 to Durban, right into Argyle Road, left into Umgeni Road, right into Leopold Street, right into Warwick Avenue, right into Alice Street, left into Albert Street, into Umgeni Road to Crabbe Street Taxi Rank



## **12.6** ROUTE 6.

From approved Taxi Ranks in Durban to approved Taxi Ranks in Newcastle direct and return

Forward Trip

Route:

From Crabbe Street Taxi Rank, into Osborne Street, into First Avenue into Epsome Road and turn into Leopold Street, into and along N3 and proceed to R103 at Colenso into and along R103, into and along N11 to Newcastle, turn into Allen Street, into Kirkland Street, Voortrekker Street to Newcastle Taxi Rank and return.

Return Trip

Route:

From Newcastle Taxi Rank into Voortrekker Street, into Kirkland Street, into Allen Street, into and along N11, into and along R103, join N3 at Colenso, into and along N3 to Durban, into Old Dutch Road, Alice Street

#### **12.7** ROUTE 7

From approved Taxi Rank in Durban to approved Taxi Rank in Ladysmtih direct and return

Forward Trip

Route:

From Crabbe Street Taxi Rank, into Osborne Street into First Avenue, join Epsome Road, Umgeni Road into Leopold Street join N3 and proceed along N3, from N3 onto R103 at Colenso join N11 into Ladysmith and turn at Queen Street to Ladysmith Taxi Rank and return.

Return Trip

Route:

From Ladysmith Taxi Rank into Queen Street, into N11, into and along R103, join N3 at Colenso, into and along N3 to Durban, into Old Dutch Road, Alice Street, left into Albert Street, Umgeni Road to Crabbe Street Taxi Rank.

## **12.8** ROUTE8

From approved Taxi Rank in Durban to approved Taxi Rank in Gingindlovu direct and return

Forward Trip

Route:

From Crabbe Street Taxi Rank, into Osborne Street, into First Avenue / Stamfordhill Road into Argyle Road join M4 proceed to N2 at Ballito, proceed along the N2 to R258, into and along R258, into and along road R102 to Main Street, Gingindlovu, continue along Main Street to Gingindlovu Taxi Rank and return.

Return Trip

Route:

From Gingindlovu Taxi Rank into Main Street, into and along R102, into and along R258, into N2, join M4 at Ballito, proceed along M4 to Durban, right into Argyle Road, left into Umgeni Road, right into Leopold Street, right into Warwick Avenue, right into Alice Street, left into Albert Street, into Umgeni Road to Crabbe Street Taxi Rank.



## 12.9 ROUTE 9.

From approved Taxi Rank in Durban to approved Taxi Ranks in Empangeni direct and return

#### Forward Trip

Route:

From Crabbe Street Taxi Rank, into Osborne Street, into First Avenue / Stamfordhill Road into Argyle Road join M4 proceed to N2 at Ballito, into and along N2 to R66, into and along R66 by passing Gingindlovu, into along R102 to Empangeni, left into and along John Ross Highway to Empangeni "A" Taxi Rank and return.

#### Return Trip

Route:

From Empangeni "A" Taxi Rank into and along John Ross Highway, right into R102, into and along R66 by passing Gingindlovu, into and along N2, join M4 at Ballito, proceed along M4 to Durban, right into Argyle Road, left into Umgeni Road, right into Leopold Street, right into Warwick Avenue, right into Alice Street, left into Albert Street, into Umgeni Road to Crabbe Street taxi Rank.

## Forward Trip

Route:

From Crabbe Street Taxi Rank, into Osborne Street, into First Avenue / Stamfordhill Road into Argyle Road join M4 proceed to N2 at Ballito, into and along N2 to R66, into and along R66 by passing Gingindlovu into and along R102, into and along Tanner Road (Empangeni Rail), to "B" Rank Empangeni Rail and return.

#### Return Trip

Route:

From "B" Rank Empangeni Rail into and along Tanner Road, into and along R102, into and along R66 by passing Gingindlovu, into N2, join M4 at Ballito, proceed along M4 to Durban, right into Argyle Road, into Umgeni Road, right into Leopold Street, right into Warwick Avenue, right into Alice Street, left into Albert Street, into Umgeni Road to Crabbe Street Taxi rank.

# **12.10** ROUTE 10.

From approved Taxi Rank in Durban to approved Taxi Rank in Mandini direct and return

## Forward Trip

Route:

From Cartwright Flats Taxi Rank into Umgeni Road turn into Argyle Road and join M4 proceed to N2 at Ballito, into and along N2 until R245, into and along R245 via Darnall to R102, into and along R102 to R258 into Mandini, into and along main road Mandini to Amatikulu ranking at the Mandini Taxi Rank and return.

Return Trip

Route:

From Mandini Taxi Rank into and along Main Road from Amatikulu, into R258, into and along R102 via Darnall into and along R245, into N2, join M4 at Ballito, proceed along M4 to Durban, right into Argyle Road, left into Umgeni Road, right into Leopold Street, right into Warwick Avenue, right into Alice Street, left into Albert Street to Cartwright Flats Taxi Rank.

# **12.11** ROUTE 11.

From approved Taxi Ranks in Durban to approved Taxi Rank in Melmoth direct and return

## Forward Trip

Route:

From Crabbe Street Taxi Rank, left into Osborne, into First Avenue / Stamfordhill Road into Argyle Road join M4 proceed to N2 at Ballito, into and along N2 to R66, into and along R66 to Melmoth, into and Victoria Street to Melmoth Taxi Rank and return.

# Return Trip

Route:

From Melmoth Taxi Rank into Victoria Street, into and along R66, into and along N2, join M4 at Ballito, proceed along M4 to Durban, right into Argyle Road, left into Umgeni Road, right into Leopold Street, right in to Warwick Avenue, right into Alice Street, left into Albert Street, into Umgeni Road to Crabbe Street Taxi Rank.



## **12.12** ROUTE 12

From approved Taxi Rank in Durban to approved Taxi Rank in Babanango direct and return

Forward Trip

Route:

From Cartwright Flats Taxi Rank into Umgeni Road turn into Argyle Road and join M4 proceed to N2 at Ballito, into and along the N2 to R66, into and along R66, left into and along R68 to Taxi Rank at Babanango and return.

Return Trip

Route:

From Babanango Taxi Rank into and along R68, into and along R66, into N2, join M4 at Ballito, proceed along M4 to Durban, right into Argyle Road, left into Umgeni Road, right into Leopold Street, right into Warwick Avenue, right into Alice Street, left into Albert Street, to Cartwright Flats Taxi Rank.

## **12.13** ROUTE 13.

From approved Taxi Ranks in Durban to approved Taxi Ranks in Manguza direct and return

Forward Trip

Route:

From Cartwright Flats Taxi Rank into Umgeni Road turn into Argyle Road and join M4 proceed to N2 at Ballito, into and along N2, into and along R38, into and along R38 by passing Jozini into and along R22 to Kwangwanase, into Main Road Kwangwanase to Kwangwanse Taxi Rank and return.

Return Trip

Route:

From Kwangwanase Taxi Rank into Main Road, into and along R22, into and along R38 passing Jozini, into and along R2, join M4 at Ballito, proceed along M4 to Durban, right into Argyle Street, left into Umgeni Road, right into Leopold Street, right into Warwick Avenue, right into Alice Street, left into Albert Street, to Cartwright Flats Taxi Rank

# **12.14** ROUTE 14.

From approved Taxi Rank in Durban to approved Taxi Rank in Mtubatuba direct and return

Forward Trip

Route:

From Crabbe Street Taxi Rank, left into Osborne Street into First Avenue / Stamfordhill Road into Argyle Road join M4 proceed to N2 at Ballito, into and along N2 to Bhoboza Road (Mtubatuba) into and along Bhoboza Road, into and along Riverview Road, into and along John Ross Road, into and along Nyathi Road to Mtubatuba Taxi Rank and return.

Return Trip

Route:

From Mtubatuba Taxi Rank, into and along Nyathi Road, into and along John Ross Road, into and along Riverview Road, into and along Bhoboza Road, into and along N2, join M4 at Ballito, proceed along M4 to Durban, right into Argyle Road, left into Umgeni Road, right into Leopold Street, right into Warwick Avenue, right into Alice Street, left into Albert Street, Umgeni Road to Crabbe Street Taxi Rank.



## **12.15** ROUTE 15

From approved Taxi Rank in Durbanto approved Taxi Rank in Eshowe direct and return

Forward Trip

Route:

From Crabbe Street Taxi Rank, left into Osborne Street into First Avenue / Stamfordhill Road into Argyle Road join M4 proceed to N2 at Ballito, continue along N2 to R66, into and along R66, to Eshowe, into and along John Ross Highway, into Osborne Road to Eshowe Taxi Rank and return.

Return Trip

Route:

From Eshowe Taxi Rank into Osborne Road, into and along John Ross Highway, into and along R66, into and along N2, join M4 at Ballito, proceed along M4 to Durban, right into Argyle Road, left into Umgeni Road, right into Leopold Street, right into Warwick Avenue, right into Alice Street, left into Albert Street, Umgeni Road to Crabbe Street Taxi Rank.

## **12.16** ROUTE 16

From approved Taxi Rank in Durban to approved Taxi Rank in Mkuze direct and return

Forward Trip

Route

From Cartwright Flats Taxi Rank into Umgeni Road turn into Argyle Road and join M4 proceed to N2 at Ballito, into and along N2 right into Mkuze Main Road, into Eagle Avenue to Mkuze Taxi Rank and return.

Return Trip

Route.

From Mkuze Taxi Rank into Eagle Avenue, into Main Road, into and along N2, join M4 at Ballito, proceed along M4 to Durban, right into Argyle Road, left into Umgeni Road, right into Leopold Street, right into Warwick Avenue, right into Alice Street, left into Albert Street to Cartwright Flats Taxi Rank.

## 12.17 ROUTE 17.

From approved Taxi Rank in Durban to approved Taxi Rank in Stanger direct and re turn

Forward Trip

Route:

From Cartwright Flats Taxi Rank into Umgeni Road turn into Argyle Road and join M4, into and along M4, into R214 via Umhlali, join R102 via Shakaskraal turn into Chief Albert Luthuli Street into Balcombe Road to Kwa Dukuza/Stanger Taxi Rank and return.

Return Trip

Route:

From KwaDukuza / Stanger Taxi Rank into Balcombe Road, into Chief Albert Luthuli Street, join the R102 via Shakaskraal, into R214 via Umhlali, into and along M4 to Durban, into Argyle Road, left into Umgeni Road, right into Leopold Street, right into Warwick Avenue, right into Alice Street left into Albert Street, into Cartwright Flats Taxi Rank.

## **12.18** ROUTE 18.

From approved Taxi Ranks in Durban to approved Taxi Ranks in Pongola direct and return

Forward Trip

Route:

From Cartwright Flats Taxi Rank, into Umgeni Road, into Argyle Road join M4 proceed to N2 at Ballito, into and along N2 to Pongola, turning into Pongola Taxi Rank and return.

Return Trip

Route:

From Pongola Taxi Rank, into and along N2, join M4 at Ballito, proceed along M4 to Durban, right into Argyle Road, left into Umgeni Road, right into Leopold Street, right into Warwick Avenue, right into Alice Street left into Albert Street, into Cartwright Flats Taxi Rank.



**REGION: ALL** 

## 12.19 ROUTE 19

From approved Taxi Rank in Durban to approved Taxi Rank in Nongoma

#### Forward Trip

Route:

From Crabbe Street Taxi Rank left into Osborne Street, into First Avenue / Stamfordhill Road into Argyle Road and join M4 proceed to N2 at Ballito, into and along N2 to R66, into and along R66 by passing Eshowe, into and along R34, turn to R66 to Nongoma by passing Ulundi to Nongoma Taxi Rank and return.

#### Return Trip

Route:

From Nongoma Taxi Rank, turn into R66 by passing Ulundi, into and along R34, into and along R66 by passing Eshowe, into and along N2, join M4 at Ballito, proceed along M4 to Durban, right into Argyle Road, left into Umgeni Road, right into Leopold Street, right into Warwick Avenue, right into Alice Street, left into Albert Street, Umgeni Road, to Crabbe Street Taxi Rank.

#### 12.20 ROUTE 20.

From approved Taxi Rank in Durban to approved Taxi Rank in Hlabisa direct and return

#### Forward Trip

Route

From Crabbe Street Taxi Rank left into Osborne Street, into First Avenue / Stamfordhill Road into Argyle Road join M4 proceed to N2 at Ballito, into and along N2 to R618 at Mtubatuba, into and along R618 to Taxi Rank at Hlabisa and return.

#### Return Trip

Route:

From Hlabisa Taxi Rank into and along R618, into and along N2, join M4 at Ballito, proceed along M4 to Durban, right into Argyle Road, left into Umgeni Road, right into Leopold Street, right into Warwick Avenue, right into Alice Street, left into Albert Street, Umgeni Road to Crabbe Street Taxi Rank.

# **12.21** ROUTE 21.

From approved Taxi Rank in Durban to approved Taxi Rank in Vryheid direct and return

# Forward Trip

Route:

From Crabbe Street Taxi Rank left into Osborne Street, into First Avenue, Stamfordhill Road join M4 proceed to N2 at Ballito into and along N2, to R66 via Gingindlovu into and along R34 via Melmoth and continue to Vryheid East on R34 join Stretch Street and turn at Bocret Street to Vryheid Taxi Rank and return.

## Return Trip

Route:

From Vryheid Taxi Rank into Bocret Street, into Stretch Street, into R34 West, into and along R34 via Melmoth, into and along R66 via Gingindlovu, into and along N2, join M4 at Ballito, proceed along M4 to Durban, right into Argyle Road, left into Umgeni Road, right into Leopold Street, right into Warwick Avenue, right into Alice Street, left into Albert Street, Umgeni Road to Crabbe Street Taxi Rank.

## **NB: RETURN JOURNEY**

The return trip is the forward trip in reverse save and except where one way streets in city areas do not allow this whereupon the route shall be as close as possible to that of the forward trip and as prescribed by the relevant Local Authority.



## **12.22** | SCHEDULE "B"

Inter -Provincial Routes

#### ROUTE 1B.

From approved Taxi Rank in Durban to approved Taxi Rank in Ficksburg direct and return

## Forward Trip

Route:

From Cartwright Flats taxi rank into and along Umgeni Road right into and along Leopold Street into and along N3 to Harrismith into and along R712, into and along R711 via Fouriesberg, into and along R26 to Ficksburg, into Mc Cabe Street, into and along Toorn Street to Taxi Rank in Ficksburg and return

#### Return Tric

Route:

From Ficksburg Taxi Rank into and along Toorn Street, into McCabe Street into and along R26, into and along R711 via Ficksburg, into and along R712 to Harrismith into and along N3 to Durban, into Old Dutch Road, Alice Street, left into Albert Street, into Cartwright Flats Taxi Rank.

Alternatively via Pinetown on return trips to Durban (Drop passengers only):

From Ficksburg Taxi Rank...to N3 into and along M13 to Pinetown into and along Old Main Road right into Crompton Street to M13, join N3 at Paradise Valley into and along N3 to Durban, into Old Dutch Road, Alice Street left into Albert Street to Cartwright Flats Taxi Rank.

No passengers to be picked up in Pinetown.

# 12.23 ROUTE 2B.

From approved Taxi Rank in Durban to Wanderers Street, Johannesburg to Park City Taxi Rank No. 2 direct and return

# Forward Trip

Route

From Crabbe Street / Osborne Street Taxi Rank into First Avenue, Epsome Road, Umgeni Road, Leopold Street, into and along N3 by passing Pietermartizburg, Harrismith to M2 West Johannesburg, into and along Harrow Road, Anderson Street, Troy Street, Plain Street, Wanderers Street, to Wanderers Street Taxi Rank Johannesburg and return.

# Return Trip

Route:

From Wanderers Street Taxi Rank into Plain Street, Troy Street, Anderson Street, into and along Harrow Road, into and along M2 East, into and along N3 passing Harrismith, and Pietermaritzburg to Durban, into Old Dutch Road, Alice Street, left into Albert Street, Umgeni Road into Crabbe Street / Osborne Street Taxi Rank.

Alternatively via Pinetown on return trips to Durban (Drop passengers only):

From Johannesburg...to N3 into and along M13 to Pinetown into and along Old Main Road right into Crompton Street to M13, join N3 at Paradise Valley into and along N3 to Durban, into Old Dutch Road, Alice Street left into Albert Street, Umgeni Road to Crabbe Street / Osborne Street Taxi Rank.

No passengers to be picked up in Pinetown.



**REGION: ALL** 

## **12.24** ROUTE 3B

From approved Taxi Rank in Durban to approved Taxi Rank in Qwagwa direct and return

Forward Trip

Route:

From Cartwright Flats Taxi Rank into and along Umgeni Road, into and along Leopold Street, into and along N3 to Harrismith from Harrismith along R712, into and along R57 to Phuthaditjaba into and along Mampoi Street to Qwaqwa Taxi Rank and return.

Alternatively ...into and along N3 to R74, into and along R74, to R712, into and along R712, into and along R57 to Phuthaditjaba, Mampoi Street to Qwaqwa Taxi Rank and return.

Return Trip

Route

From Qwaqwa Taxi Rank into and along Mampoi Street, into and along R57, into and along R712 to Harrismith, into and along N3 to Durban, into Old Dutch Road, Alice Street, left into Albert Street, into Cartwright Flats Taxi Rank.

Alternatively via Pinetown on return trips to Durban (Drop passengers only):

From Qwaqwa Taxi Rank...to N3 into and along M13 to Pinetown into and along Old Main Road right into Crompton Street to M13, join N3 at Paradise Valley into and along N3 to Durban into Old Dutch Road, Alice Street left into Albert Street to Cartwright Flats Taxi Rank.

No passengers to be picked up in Pinetown.

# **12.25** ROUTE 4B.

From approved Taxi Rank in Durban to approved Taxi Rank in Welkom direct and return

Forward Trip

Route:

From Cartwright Flats Taxi Rank into and along Umgeni Road, right into and along Leopold Street into and along N3 to Harrismith, into and along N5 via Bethlehem, Senekal, into and along R70 via Ventersberg, into and along R73 via Virginia into and along Power Road to Constantia / Mothusi Road to Taxi Rank in Welkom and return.

Return Trip

Route:

From Welkom Taxi Rank into Constantia / Mothusi Road, into and along Power Road, into and along R73 via Virginia, into and along R70 via Ventersberg, into and along N5 via Senekal and Bethlehem, into Harrismith, into and along N3 to Durban, into Old Dutch Road, Alice Street, left into Albert Street, into Cartwright Flats Taxi Rank.

Alternatively via Pinetown on return trips to Durban (Drop passengers only):

From Welkom...to N3 into and along M13 to Pinetown into and along Old Main Road right into Crompton Street to M13, join N3 at Paradise Valley into and along N3 to Durban into Old Dutch Road, Alice Street to Cartwright Flats Taxi Rank.

No passengers to be picked up in Pinetown.

NB: RETURN JOURNEY

The return trip is the forward trip in reverse save and except where one way streets in city areas do not allow this whereupon the route shall be as close as possible to that of the forward trip and as prescribed by the relevant Local Authority.



**GAZETTE** 

LGKZNG13-2017-JUL REGION: ALL

1) Application Number: APP0090015

3) Applicant: S GCABA ID NO. 3901150293088

Association: DURBAN LONG DISTANCE TAXI

**ASSOCIATION** 

5) Existing Licence Holder: NOT APPLICABLE

**ID NO. NOT APPLICABLE** 

2) Gazette Number: LGKZNG13-2017-JUL

4) Applicant Address: 32 UMNGENI RD 273 UMNGENU CENTRE DURBAN, KWA ZULU NATAL 4001

6) Existing Licence Holder Address:

NOT APPLICABLE

7) Type of application: NEW OPERATING LICENCE

9) Vehicle Type: MINIBUS TAXI 10) 1 X 9-1

11) Region: DURBAN CENTRAL

8) Operating Licence Number: LKNKZN017496

**10)** 1 X 9-16 (SEATED) + 0 (STANDING)

**12.1** ROUTE 4.

From approved Taxi Ranks in Durban to approved Taxi Ranks in Mahlabathini direct and return

Forward Trip Route:

From Crabbe Street Taxi Rank, into Osborne Street, into First Avenue / Stamfordhill Road into Argyle Road and join M4 proceed to N2 at Ballito, into and along N2 to R66, into and along R66 by passing Eshowe, into and along

R34, right into and along R66 to Ulundi, into Princess Magogo Street to Ūlundi Taxi Rank and return.

Return Trip

Route:

From Ulundi Taxi Rank into Princess Mgogo Street, into and along R66, into and along R34, into and along R66 by passing Eshowe, into and along N2, join M4 at Ballito, proceed along M4 to Durban, right into Argyle Road, left into Umgeni Road, right into Leopold Street, right into Warwick Avenue, right into Alice Street, left into Albert Street, into Umgeni Road to Crabbe Street Taxi Rank.

**12.2** ROUTE 2.

From approved Taxi Rank in Durban to approved Taxi Rank in Kranskop direct and return

Forward Trip

Route:

From Cartwright Flats Taxi Rank into Umgeni Road turn into Argyle Road and join M4 proceed to N2 at Ballito, proceed along N2 into and along R74 by passing Stanger to Kranskop, right into Main Road Kranskop to Kranskop Taxi Rank and return.

Return Trip

Route:

From Kranskop Taxi Rank, into Main Road, into and along R74 by passing Stanger, into and along N2, join M4 at Ballito, proceed along M4 to Durban, right into Argyle Road, left into Umgeni Road, right into Leopold Street, right into Warwick Avenue, right into Alice Street, left into Albert Street to Cartwright Flats Taxi Rank.



## 12.3 DURBAN LONG DISTANCE TAXI ASSOCIATION

SCHEDULE "A"

**Provincial Routes** 

ROUTE 1

1. From approved Taxi Rank in Durban to Approved Taxi Rank in Dundee direct and return

Forward trip

Route:

From Crabbe Street Taxi Rank, into Osborne Street, into First Avenue join Epsome Road, Umgeni Road into Leopold Street join N3 and proceed along N3 to R103 at Colenso, along R103 join N11 proceed to R692 to Dundee into and along R68 into Dundee and turn to Victoria Street Taxi Rank in Dundee and return.

Return Trip

Route:

From Victoria Street Taxi Rank into and along R68, into and along R692, into and along N11, into and along R103, join N3 at Colenso, into and along N3 to Durban, Old Dutch Road, Alice Street, left into Albert Street, Umgeni Road to Crabbe Street Taxi Rank.

#### **12.4** ROUTE3

From approved Taxi Rank in Durban to approved Taxi Rank in Richardsbay direct and return

Forward Trip

Route:

From Crabbe Street Taxi Rank, into Osborne Street, into First Avenue / Stamfordhill Road into Argyle Road join M4 proceed to N2 at Ballito, into and along N2 to R34, into and along R34 (John Ross Highway), into and along Bullion Road, into Kruger Rand Road to Richardsbay Taxi Rank and return.

Return Trip

Route:

From Richardsbay Taxi Rank, into Kruger Rand road, into and along Bullion road, along R34 (John Ross Highway), into and along N2, join M4 at Ballito, proceed along M4 to Durban, right into Argyle Road, left into Umgeni road, right into Leopold Street, right into Warwick avenue, right into Alice Street, left into Albert Street, into Umgeni Road into Crabbe Street Taxi Rank.

# **12.5** ROUTE 5.

From approved Taxi Ranks in Durban to approved Taxi Ranks in Hluhluwe direct and return

Forward Trip

Route:

From Crabbe Street Taxi Rank, into Osborne Street, into First Avenue / Stamfordhill Road into Argyle Road join M4 proceed to N2 at Ballito, into and along N2 to R22 at Hluhluwe into and along R22, to Main Road Hluluwe, into Hluluwe Taxi Rank and return.

Return Trip

Route:

From Hluluwe Taxi Rank, into Main Road, into and along R22, into and along N2, join M4 at Ballito, proceed along M4 to Durban, right into Argyle Road, left into Umgeni Road, right into Leopold Street, right into Warwick Avenue, right into Alice Street, left into Albert Street, into Umgeni Road to Crabbe Street Taxi Rank



## **12.6** ROUTE 6.

From approved Taxi Ranks in Durban to approved Taxi Ranks in Newcastle direct and return

Forward Trip

Route:

From Crabbe Street Taxi Rank, into Osborne Street, into First Avenue into Epsome Road and turn into Leopold Street, into and along N3 and proceed to R103 at Colenso into and along R103, into and along N11 to Newcastle, turn into Allen Street, into Kirkland Street, Voortrekker Street to Newcastle Taxi Rank and return.

Return Trip

Route:

From Newcastle Taxi Rank into Voortrekker Street, into Kirkland Street, into Allen Street, into and along N11, into and along R103, join N3 at Colenso, into and along N3 to Durban, into Old Dutch Road, Alice Street

#### **12.7** ROUTE 7

From approved Taxi Rank in Durban to approved Taxi Rank in Ladysmtih direct and return

Forward Trip

Route:

From Crabbe Street Taxi Rank, into Osborne Street into First Avenue, join Epsome Road, Umgeni Road into Leopold Street join N3 and proceed along N3, from N3 onto R103 at Colenso join N11 into Ladysmith and turn at Queen Street to Ladysmith Taxi Rank and return.

Return Trip

Route:

From Ladysmith Taxi Rank into Queen Street, into N11, into and along R103, join N3 at Colenso, into and along N3 to Durban, into Old Dutch Road, Alice Street, left into Albert Street, Umgeni Road to Crabbe Street Taxi Rank.

## **12.8** ROUTE8

From approved Taxi Rank in Durban to approved Taxi Rank in Gingindlovu direct and return

Forward Trip

Route:

From Crabbe Street Taxi Rank, into Osborne Street, into First Avenue / Stamfordhill Road into Argyle Road join M4 proceed to N2 at Ballito, proceed along the N2 to R258, into and along R258, into and along road R102 to Main Street, Gingindlovu, continue along Main Street to Gingindlovu Taxi Rank and return.

Return Trip

Route:

From Gingindlovu Taxi Rank into Main Street, into and along R102, into and along R258, into N2, join M4 at Ballito, proceed along M4 to Durban, right into Argyle Road, left into Umgeni Road, right into Leopold Street, right into Warwick Avenue, right into Alice Street, left into Albert Street, into Umgeni Road to Crabbe Street Taxi Rank.



## 12.9 ROUTE 9

From approved Taxi Rank in Durban to approved Taxi Ranks in Empangeni direct and return

#### Forward Trip

Route:

From Crabbe Street Taxi Rank, into Osborne Street, into First Avenue / Stamfordhill Road into Argyle Road join M4 proceed to N2 at Ballito, into and along N2 to R66, into and along R66 by passing Gingindlovu, into along R102 to Empangeni, left into and along John Ross Highway to Empangeni "A" Taxi Rank and return.

#### Return Trip

Route:

From Empangeni "A" Taxi Rank into and along John Ross Highway, right into R102, into and along R66 by passing Gingindlovu, into and along N2, join M4 at Ballito, proceed along M4 to Durban, right into Argyle Road, left into Umgeni Road, right into Leopold Street, right into Warwick Avenue, right into Alice Street, left into Albert Street, into Umgeni Road to Crabbe Street taxi Rank.

## Forward Trip

Route:

From Crabbe Street Taxi Rank, into Osborne Street, into First Avenue / Stamfordhill Road into Argyle Road join M4 proceed to N2 at Ballito, into and along N2 to R66, into and along R66 by passing Gingindlovu into and along R102, into and along Tanner Road (Empangeni Rail), to "B" Rank Empangeni Rail and return.

#### Return Trip

Route:

From "B" Rank Empangeni Rail into and along Tanner Road, into and along R102, into and along R66 by passing Gingindlovu, into N2, join M4 at Ballito, proceed along M4 to Durban, right into Argyle Road, into Umgeni Road, right into Leopold Street, right into Warwick Avenue, right into Alice Street, left into Albert Street, into Umgeni Road to Crabbe Street Taxi rank.

# **12.10** ROUTE 10.

From approved Taxi Rank in Durban to approved Taxi Rank in Mandini direct and return

# Forward Trip

Route:

From Cartwright Flats Taxi Rank into Umgeni Road turn into Argyle Road and join M4 proceed to N2 at Ballito, into and along N2 until R245, into and along R245 via Darnall to R102, into and along R102 to R258 into Mandini, into and along main road Mandini to Amatikulu ranking at the Mandini Taxi Rank and return.

Return Trip

Route:

From Mandini Taxi Rank into and along Main Road from Amatikulu, into R258, into and along R102 via Darnall into and along R245, into N2, join M4 at Ballito, proceed along M4 to Durban, right into Argyle Road, left into Umgeni Road, right into Leopold Street, right into Warwick Avenue, right into Alice Street, left into Albert Street to Cartwright Flats Taxi Rank.

# 12.11 ROUTE 11.

From approved Taxi Ranks in Durban to approved Taxi Rank in Melmoth direct and return

## Forward Trip

Route:

From Crabbe Street Taxi Rank, left into Osborne, into First Avenue / Stamfordhill Road into Argyle Road join M4 proceed to N2 at Ballito, into and along N2 to R66, into and along R66 to Melmoth, into and Victoria Street to Melmoth Taxi Rank and return.

# Return Trip

Route:

From Melmoth Taxi Rank into Victoria Street, into and along R66, into and along N2, join M4 at Ballito, proceed along M4 to Durban, right into Argyle Road, left into Umgeni Road, right into Leopold Street, right in to Warwick Avenue, right into Alice Street, left into Albert Street, into Umgeni Road to Crabbe Street Taxi Rank.



## **12.12** ROUTE 12

From approved Taxi Rank in Durban to approved Taxi Rank in Babanango direct and return

Forward Trip

Route:

From Cartwright Flats Taxi Rank into Umgeni Road turn into Argyle Road and join M4 proceed to N2 at Ballito, into and along the N2 to R66, into and along R66, left into and along R68 to Taxi Rank at Babanango and return.

Return Trip

Route:

From Babanango Taxi Rank into and along R68, into and along R66, into N2, join M4 at Ballito, proceed along M4 to Durban, right into Argyle Road, left into Umgeni Road, right into Leopold Street, right into Warwick Avenue, right into Alice Street, left into Albert Street, to Cartwright Flats Taxi Rank.

## **12.13** ROUTE 13.

From approved Taxi Ranks in Durban to approved Taxi Ranks in Manguza direct and return

Forward Trip

Route:

From Cartwright Flats Taxi Rank into Umgeni Road turn into Argyle Road and join M4 proceed to N2 at Ballito, into and along N2, into and along R38, into and along R38 by passing Jozini into and along R22 to Kwangwanase, into Main Road Kwangwanase to Kwangwanse Taxi Rank and return.

Return Trip

Route:

From Kwangwanase Taxi Rank into Main Road, into and along R22, into and along R38 passing Jozini, into and along N2, join M4 at Ballito, proceed along M4 to Durban, right into Argyle Street, left into Umgeni Road, right into Leopold Street, right into Warwick Avenue, right into Alice Street, left into Albert Street, to Cartwright Flats Taxi Rank.

# **12.14** ROUTE 14.

From approved Taxi Rank in Durban to approved Taxi Rank in Mtubatuba direct and return

Forward Trip

Route:

From Crabbe Street Taxi Rank, left into Osborne Street into First Avenue / Stamfordhill Road into Argyle Road join M4 proceed to N2 at Ballito, into and along N2 to Bhoboza Road (Mtubatuba) into and along Bhoboza Road, into and along Riverview Road, into and along John Ross Road, into and along Nyathi Road to Mtubatuba Taxi Rank and return.

Return Trip

Route:

From Mtubatuba Taxi Rank, into and along Nyathi Road, into and along John Ross Road, into and along Riverview Road, into and along Bhoboza Road, into and along N2, join M4 at Ballito, proceed along M4 to Durban, right into Argyle Road, left into Umgeni Road, right into Leopold Street, right into Warwick Avenue, right into Alice Street, left into Albert Street, Umgeni Road to Crabbe Street Taxi Rank.



## 12.15 ROUTE 15

From approved Taxi Rank in Durbanto approved Taxi Rank in Eshowe direct and return

Forward Trip

Route:

From Crabbe Street Taxi Rank, left into Osborne Street into First Avenue / Stamfordhill Road into Argyle Road join M4 proceed to N2 at Ballito, continue along N2 to R66, into and along R66, to Eshowe, into and along John Ross Highway, into Osborne Road to Eshowe Taxi Rank and return.

Return Trip

Route:

From Eshowe Taxi Rank into Osborne Road, into and along John Ross Highway, into and along R66, into and along N2, join M4 at Ballito, proceed along M4 to Durban, right into Argyle Road, left into Umgeni Road, right into Leopold Street, right into Warwick Avenue, right into Alice Street, left into Albert Street, Umgeni Road to Crabbe Street Taxi Rank.

#### **12.16** ROUTE 16

From approved Taxi Rank in Durban to approved Taxi Rank in Mkuze direct and return

Forward Trip

Route

From Cartwright Flats Taxi Rank into Umgeni Road turn into Argyle Road and join M4 proceed to N2 at Ballito, into and along N2 right into Mkuze Main Road, into Eagle Avenue to Mkuze Taxi Rank and return.

Return Trip

Route

From Mkuze Taxi Rank into Eagle Avenue, into Main Road, into and along N2, join M4 at Ballito, proceed along M4 to Durban, right into Argyle Road, left into Umgeni Road, right into Leopold Street, right into Warwick Avenue, right into Alice Street, left into Albert Street to Cartwright Flats Taxi Rank.

## 12.17 ROUTE 17.

From approved Taxi Rank in Durban to approved Taxi Rank in Stanger direct and re turn

Forward Trip

Route:

From Cartwright Flats Taxi Rank into Umgeni Road turn into Argyle Road and join M4, into and along M4, into R214 via Umhlali, join R102 via Shakaskraal turn into Chief Albert Luthuli Street into Balcombe Road to Kwa Dukuza/Stanger Taxi Rank and return.

Return Trip

Route:

From KwaDukuza / Stanger Taxi Rank into Balcombe Road, into Chief Albert Luthuli Street, join the R102 via Shakaskraal, into R214 via Umhlali, into and along M4 to Durban, into Argyle Road, left into Umgeni Road, right into Leopold Street, right into Warwick Avenue, right into Alice Street left into Albert Street, into Cartwright Flats Taxi Rank.

## **12.18** ROUTE 18.

From approved Taxi Ranks in Durban to approved Taxi Ranks in Pongola direct and return

Forward Trip

Route:

From Cartwright Flats Taxi Rank, into Umgeni Road, into Argyle Road join M4 proceed to N2 at Ballito, into and along N2 to Pongola, turning into Pongola Taxi Rank and return.

Return Trip

Route:

From Pongola Taxi Rank, into and along N2, join M4 at Ballito, proceed along M4 to Durban, right into Argyle Road, left into Umgeni Road, right into Leopold Street, right into Warwick Avenue, right into Alice Street left into Albert Street, into Cartwright Flats Taxi Rank.



## 12.19 ROUTE 19.

From approved Taxi Rank in Durban to approved Taxi Rank in Nongoma

#### Forward Trip

Route:

From Crabbe Street Taxi Rank left into Osborne Street, into First Avenue / Stamfordhill Road into Argyle Road and join M4 proceed to N2 at Ballito, into and along N2 to R66, into and along R66 by passing Eshowe, into and along R34, turn to R66 to Nongoma by passing Ulundi to Nongoma Taxi Rank and return.

#### Return Trip

Route:

From Nongoma Taxi Rank, turn into R66 by passing Ulundi, into and along R34, into and along R66 by passing Eshowe, into and along N2, join M4 at Ballito, proceed along M4 to Durban, right into Argyle Road, left into Umgeni Road, right into Leopold Street, right into Warwick Avenue, right into Alice Street, left into Albert Street, Umgeni Road, to Crabbe Street Taxi Rank.

#### **12.20** ROUTE 20.

From approved Taxi Rank in Durban to approved Taxi Rank in Hlabisa direct and return

#### Forward Trip

Route

From Crabbe Street Taxi Rank left into Osborne Street, into First Avenue / Stamfordhill Road into Argyle Road join M4 proceed to N2 at Ballito, into and along N2 to R618 at Mtubatuba, into and along R618 to Taxi Rank at Hlabisa and return.

#### Return Trip

Route:

From Hlabisa Taxi Rank into and along R618, into and along N2, join M4 at Ballito, proceed along M4 to Durban, right into Argyle Road, left into Umgeni Road, right into Leopold Street, right into Warwick Avenue, right into Alice Street, left into Albert Street, Umgeni Road to Crabbe Street Taxi Rank.

# **12.21** ROUTE 21.

From approved Taxi Rank in Durban to approved Taxi Rank in Vryheid direct and return

# Forward Trip

Route:

From Crabbe Street Taxi Rank left into Osborne Street, into First Avenue, Stamfordhill Road join M4 proceed to N2 at Ballito into and along N2, to R66 via Gingindlovu into and along R34 via Melmoth and continue to Vryheid East on R34 join Stretch Street and turn at Bocret Street to Vryheid Taxi Rank and return.

# Return Trip

Route:

From Vryheid Taxi Rank into Bocret Street, into Stretch Street, into R34 West, into and along R34 via Melmoth, into and along R66 via Gingindlovu, into and along N2, join M4 at Ballito, proceed along M4 to Durban, right into Argyle Road, left into Umgeni Road, right into Leopold Street, right into Warwick Avenue, right into Alice Street, left into Albert Street, Umgeni Road to Crabbe Street Taxi Rank.

# **NB: RETURN JOURNEY**

The return trip is the forward trip in reverse save and except where one way streets in city areas do not allow this whereupon the route shall be as close as possible to that of the forward trip and as prescribed by the relevant Local Authority.



**REGION: ALL** 

## **12.22** | SCHEDULE "B"

Inter -Provincial Routes

#### **ROUTE 1B**

From approved Taxi Rank in Durban to approved Taxi Rank in Ficksburg direct and return

## Forward Trip

Route:

From Cartwright Flats taxi rank into and along Umgeni Road right into and along Leopold Street into and along N3 to Harrismith into and along R712, into and along R711 via Fouriesberg, into and along R26 to Ficksburg, into Mc Cabe Street, into and along Toorn Street to Taxi Rank in Ficksburg and return

#### Return Trip

Route:

From Ficksburg Taxi Rank into and along Toorn Street, into McCabe Street into and along R26, into and along R711 via Ficksburg, into and along R712 to Harrismith into and along N3 to Durban, into Old Dutch Road, Alice Street, left into Albert Street, into Cartwright Flats Taxi Rank.

Alternatively via Pinetown on return trips to Durban (Drop passengers only):

From Ficksburg Taxi Rank...to N3 into and along M13 to Pinetown into and along Old Main Road right into Crompton Street to M13, join N3 at Paradise Valley into and along N3 to Durban, into Old Dutch Road, Alice Street left into Albert Street to Cartwright Flats Taxi Rank.

No passengers to be picked up in Pinetown.

# 12.23 ROUTE 2B.

From approved Taxi Rank in Durban to Wanderers Street, Johannesburg to Park City Taxi Rank No. 2 direct and return

# Forward Trip

Route:

From Crabbe Street / Osborne Street Taxi Rank into First Avenue, Epsome Road, Umgeni Road, Leopold Street, into and along N3 by passing Pietermartizburg, Harrismith to M2 West Johannesburg, into and along Harrow Road, Anderson Street, Troy Street, Plain Street, Wanderers Street, to Wanderers Street Taxi Rank Johannesburg and return.

# Return Trip

Route:

From Wanderers Street Taxi Rank into Plain Street, Troy Street, Anderson Street, into and along Harrow Road, into and along M2 East, into and along N3 passing Harrismith, and Pietermaritzburg to Durban, into Old Dutch Road, Alice Street, left into Albert Street, Umgeni Road into Crabbe Street / Osborne Street Taxi Rank.

Alternatively via Pinetown on return trips to Durban (Drop passengers only):

From Johannesburg...to N3 into and along M13 to Pinetown into and along Old Main Road right into Crompton Street to M13, join N3 at Paradise Valley into and along N3 to Durban, into Old Dutch Road, Alice Street left into Albert Street, Umgeni Road to Crabbe Street / Osborne Street Taxi Rank.

No passengers to be picked up in Pinetown.



## 12.24 ROUTE 3B.

From approved Taxi Rank in Durban to approved Taxi Rank in Qwagwa direct and return

#### Forward Trip

Route:

From Cartwright Flats Taxi Rank into and along Umgeni Road, into and along Leopold Street, into and along N3 to Harrismith from Harrismith along R712, into and along R57 to Phuthaditjaba into and along Mampoi Street to Qwaqwa Taxi Rank and return.

Alternatively ...into and along N3 to R74, into and along R74, to R712, into and along R712, into and along R57 to Phuthaditjaba, Mampoi Street to Qwaqwa Taxi Rank and return.

# Return Trip

Route

From Qwaqwa Taxi Rank into and along Mampoi Street, into and along R57, into and along R712 to Harrismith, into and along N3 to Durban, into Old Dutch Road, Alice Street, left into Albert Street, into Cartwright Flats Taxi Rank.

Alternatively via Pinetown on return trips to Durban (Drop passengers only):

From Qwaqwa Taxi Rank...to N3 into and along M13 to Pinetown into and along Old Main Road right into Crompton Street to M13, join N3 at Paradise Valley into and along N3 to Durban into Old Dutch Road, Alice Street left into Albert Street to Cartwright Flats Taxi Rank.

No passengers to be picked up in Pinetown.

# **12.25** ROUTE 4B.

From approved Taxi Rank in Durban to approved Taxi Rank in Welkom direct and return

## Forward Trip

Route:

From Cartwright Flats Taxi Rank into and along Umgeni Road, right into and along Leopold Street into and along N3 to Harrismith, into and along N5 via Bethlehem, Senekal, into and along R70 via Ventersberg, into and along R73 via Virginia into and along Power Road to Constantia / Mothusi Road to Taxi Rank in Welkom and return.

# Return Trip

Route:

From Welkom Taxi Rank into Constantia / Mothusi Road, into and along Power Road, into and along R73 via Virginia, into and along R70 via Ventersberg, into and along N5 via Senekal and Bethlehem, into Harrismith, into and along N3 to Durban, into Old Dutch Road, Alice Street, left into Albert Street, into Cartwright Flats Taxi Rank.

Alternatively via Pinetown on return trips to Durban (Drop passengers only):

From Welkom...to N3 into and along M13 to Pinetown into and along Old Main Road right into Crompton Street to M13, join N3 at Paradise Valley into and along N3 to Durban into Old Dutch Road, Alice Street to Cartwright Flats Taxi Rank.

No passengers to be picked up in Pinetown.

## **NB: RETURN JOURNEY**

The return trip is the forward trip in reverse save and except where one way streets in city areas do not allow this whereupon the route shall be as close as possible to that of the forward trip and as prescribed by the relevant Local Authority.



OLD NORTH COAST ROAD AND RETURN.

**GAZETTE** 

LGKZNG13-2017-JUL REGION: ALL

**Application Number: APP0090037** 2) Gazette Number: LGKZNG13-2017-JUL 3) Applicant: TD JAMA 4) Applicant Address: ID NO. 7909296011088 2095 STR 107614 Association: UMNGENI TAXI ASSOCIATION INANDA GLEBE INANDA KWAZULU-NATAL 5) Existing Licence Holder: NOT APPLICABLE **Existing Licence Holder Address:** 6) **ID NO. NOT APPLICABLE** NOT APPLICABLE Type of application: NEW OPERATING LICENCE **Operating Licence Number:** 8) LGKZN1303000369 Vehicle Type: MINIBUS 10) 1 X 15 (SEATED) + 0 (STANDING) 11) Region: DURBAN CENTRAL 12.1 FORWARD JOURNEY: START-MARKET ROAD RIGHT INTO LEOPOLD STREET, RIGHT INTO WARWICK AVENUE, RIGHT INTO ALICE STREET, LEFT INTO ALBERT STREET, INTO UMNGENI ROAD, RIGHT INTO INTERSITE AVENUE, RIGHT INTO KOZI PLACE AND RETURN. 12.2 RETURN JOURNEY: FROM KOZI PLACE, LEFT INTO INTERSITE AVENUE, LEFT INTO UMGENI ROAD, INTO SOLDIERS WAY, RIGHT INTO QUEEN STREET, RIGHT INTO RUSSEL STREET, LEFT INTO LEOPOLD STREET, RIGHT INTO WARWICK AVENUE, RIGHT INTO ALICE STREET, RIGHT INTO MARKET ROAD, AND PROCEED TO THE TAXI RANK ON MARKET ROAD. 12.3 RETURN JOURNEY: OLD NORTH COAST ROAD, LEFT INTO NORTH COAST ROAD, INTO UMGENI ROAD, INTO SOLDIERS WAY, RIGHT INTO QUEEN STREET, RIGHT INTO RUSSEL STREET, LEFT INTO LEOPOLD STREET, RIGHT INTO WARWICK AVENUE RIGHT INTO ALICE STREET, RIGHT INTO MARKET ROAD, AND PROCEED TO THE TAXI RANK ON MARKET ROAD. 12.4 FOWARD JOURNEY: MARKET ROAD, RIGHT INTO LEOPOLD STREET, RIGHT INTO WARWICK AVENUE, RIGHT INTO ALICE

STREET, LEFT INTO ALBERT STREET, INTO UMGENI ROAD, INTO NORTH COAST ROAD, RIGHT INTO



**GAZETTE** 

LGKZNG13-2017-JUL REGION: ALL

1)	Application Number: APP0090039	2)	Gazette Number: LGKZNG13-2017-JUL
3)	Applicant: WS MBATHA ID NO. 8306015470084 Association: UMNGENI TAXI ASSOCIATION	4)	Applicant Address: N991 UMLAZI UMLAZI DURBAN KWA-ZULU NATAL 4066
5)	Existing Licence Holder: NOT APPLICABLE ID NO. NOT APPLICABLE	6)	Existing Licence Holder Address: NOT APPLICABLE
7)	Type of application: NEW OPERATING LICENCE	8)	<b>Operating Licence Number:</b> LKNKZN0144436
9)	Vehicle Type: MINIBUS	10)	1 X 13 (SEATED) + 0 (STANDING)
11)	Region: DURBAN CENTRAL		
12.1	Forward Journey: Start-Market Road, right into Leopold street, right into Warwick Avenue, right into Alice Street, left into Albert Street, into Umngeni Road, right into intersite Avenue, right into Kozi place and return.		
12.2	Return Journey: From Kozi place, left into intersite Avenue, left into Umngeni Road, into Soldiers Way, right into Queen Street, right into Russel street, left into Loepold Street, right into Warwick Avenue, right into Alice Street, right into Market Road, and proceed to the taxi Rank on Market Road.		
12.3	Return Journey: Old North Coast Road, left into North Coast Road, into Umngenu Road, into Soldiers Way, right into Queen street right into Russel street, left into Leopold Street, right into Warwick Avenue right into Alice street, right into Market Road, and proceed to the Taxi Rank on Market Road		
12.4	Foward Journey: Start - Market road, right into Leopold street, right into Warwick Avenue, right into Alice Street, left into Albert Street, into Umngeni Road, into North Coast Road, right into Old North Coast Road and return.		



**REGION: ALL** 

	Province of KwaZ	'ulu-Natal		REGION: ALL
1)	Application Number: APP00900	)41	2)	Gazette Number: LGKZNG13-2017-JUL
3)	Applicant: WM KUNENE ID NO. 6801265551080 Association: INANDA-CROSSR ASSOCIATION	OADS TAXI	4)	Applicant Address: 02 SPARROW ROAD YELLOWWOOD PARK DURBAN KWA-ZULU NATAL 4000
5)	Existing Licence Holder: NOT A ID NO. NOT APPLICABLE	APPLICABLE	6)	Existing Licence Holder Address: NOT APPLICABLE
7)	Type of application: NEW OPER	RATING LICENCE	8)	Operating Licence Number: LKNKZN0123399
9)	Vehicle Type: MINIBUS		10)	1 X 15 (SEATED) + 0 (STANDING)
11)	Region: GREATER NORTH			
12.1	1. FROM EMTSHEBENI TAX     MALANDELA ROAD RIGHT 1			SROADS RIGHT ALONG M25, RIGHT
12.2		ΓΟ JABULA ROAD AND		HOSTEL RIGHT TO MALANDELA ROAD, LEFT ED TO THE END POINT AT THE INTERSECTION
12.3	3. FROM EMTSHEBENI TAXI RANK USINING ROUTE TO M25, EMTSHEBHENI TAXI RANK AND TO AREAS DESCRIBED ABOVE TO TONGAAT TAXI RANK PROCEED ALONG NTOKOZO ROAD, RIGHT MUSA ROAD, RIGHT MALANDELA ROAD, INTO HANSLET ROAD, RIGHT ABERDARE DRIVE, RIGHT PHOENIX HIGHWAY, PASS MAHATMA GHANDI MEMORIAL HOSPITAL LEFT R102, TURN RIGHT PHOENIX HIGHWAY, LEFT R102, RIGHT INANDA ROAD, LEFT IRELAND STREET, DROP OFF AT VERULAM TAXI RANK, TURN AROUND AT THE RANK AND PROCEED ON IRELAND STREET, RIGHT INANDA, RIGHT R102, LEFT INTO MARKET LANE AND PROCEED TO TONGAAT TAXI RANK AND RETUIRN BACK ON THE SAME ROUTE.  TO VERULAM TAXI RANK PROCEED ALONG NTOKOZO ROAD, RIGHT MUSA ROAD, RIGHT MALANDELA ROAD, RIGHT INTO M25 ALONG M25, LEFT INTO R102, TURN RIGHT PHOENIX HIGHWAY, LEFT INTO R102, RIGHT INANDA ROAD, LEFT TURN IRELAND STREET DROP OFF AT VERULAM TAXI RANK AND RETURN THE SAME ROUTE.			
12.4	FROM EMTSHEBHENI TAXI EMEPHINI DAM AND RETUR	RANK ON M25, STRAIC IN BACK ON THE SAM IG AT THE INTERSECT	GHT TO I	ALA'S HOUSE P138, LEFT DALMEY MAIN ROAD UNTIL E. FROM EMTSHEBHENI TAXI RANK M25, 8 AND MOLWENI ROAD AT GWALA'S HOUSE



REGION: ALL

	Province of KwaZulu-Natal		REGION: ALL	
1)	Application Number: APP0090042	2)	Gazette Number: LGKZNG13-2017-JUL	
3)	Applicant: MSS NGCOBO ID NO. 6704115382088 Association: INANDA-CROSSROADS TAXI ASSOCIATION	4)	Applicant Address: 7CASTLEHILL NEWLANDS WEST KWAZULU NATAL KWA-ZULU NATAL 4037	
5)	Existing Licence Holder: NOT APPLICABLE ID NO. NOT APPLICABLE	6)	Existing Licence Holder Address: NOT APPLICABLE	
7)	Type of application: NEW OPERATING LICENCE	8)	Operating Licence Number: LKNKZN0123435	
9)	Vehicle Type: MINIBUS TAXI	10)	1 X 9-16 (SEATED) + 0 (STANDING)	
11)	Region: GREATER NORTH			
12.1	FROM EMTSHEBENI TAXI RANK TO KWAMASH MALANDELA ROAD RIGHT TO CROSSROADS TAX			
12.2	2. FROM EMTSHEBENI TAXI RANK TO KWAMASHU MENS HOSTEL RIGHT TO MALANDELA ROAD, LEFT INTO MUSA ROAD, LEFT INTO JABULA ROAD AND PROCEED TO THE END POINT AT THE INTERSECTION OF JABULA ROAD AND NTOKOZO ROAD.			
12.3	3. FROM EMTSHEBENI TAXI RANK USINING ROUTE TO M25, EMTSHEBHENI TAXI RANK AND TO AREAS DESCRIBED ABOVE TO TONGAAT TAXI RANK PROCEED ALONG NTOKOZO ROAD, RIGHT MUSA ROAD, RIGHT MALANDELA ROAD, INTO HANSLET ROAD, RIGHT ABERDARE DRIVE, RIGHT PHOENIX HIGHWAY, PASS MAHATMA GHANDI MEMORIAL HOSPITAL LEFT R102, TURN RIGHT PHOENIX HIGHWAY, LEFT R102, RIGHT INANDA ROAD, LEFT IRELAND STREET, DROP OFF AT VERULAM TAXI RANK, TURN AROUND AT THE RANK AND PROCEED ON IRELAND STREET, RIGHT INANDA, RIGHT R102, LEFT INTO MARKET LANE AND PROCEED TO TONGAAT TAXI RANK AND RETUIRN BACK ON THE SAME ROUTE. TO VERULAM TAXI RANK PROCEED ALONG NTOKOZO ROAD, RIGHT MUSA ROAD, RIGHT MALANDELA ROAD, RIGHT INTO M25 ALONG M25, LEFT INTO R102, TURN RIGHT PHOENIX HIGHWAY, LEFT INTO R102, RIGHT INANDA ROAD, LEFT TURN IRELAND STREET DROP OFF AT VERULAM TAXI RANK AND RETURN THE SAME ROUTE.			
12.4	4. FROM EMTSHEBENI TO MOLWENI VIA EMEPH FROM EMTSHEBHENI TAXI RANK ON M25, STRAIG EMEPHINI DAM AND RETURN BACK ON THE SAM STRAIGHT TO P138 TURNING AT THE INTERSECT AND RETURN BACK ON THE SAME ROUTE.	GHT TO IE ROUT	P138, LEFT DALMEY MAIN ROAD UNTIL E. FROM EMTSHEBHENI TAXI RANK M25,	

2)

4)

6)



**GAZETTE** 

LGKZNG13-2017-JUL **REGION: ALL** 

**Application Number: APP0090043** 

3) Applicant: WM KUNENE ID NO. 6801265551080

Association: INANDA-CROSSROADS TAXI

**ASSOCIATION** 

5)

Type of application: NEW OPERATING LICENCE 7)

Vehicle Type: MINIBUS

**Existing Licence Holder:** NOT APPLICABLE **ID NO.** NOT APPLICABLE

8) Operating Licence Number: LKNKZN0123400

**Existing Licence Holder Address:** 

Gazette Number: LGKZNG13-2017-JUL

10) 1 X 15 (SEATED) + 0 (STANDING)

**Applicant Address:** 

KWA-ZULU NATAL

**NOT APPLICABLE** 

**DURBAN** 

2920

02 SPARROW ROAD

YELLOWWOOD PARK

11) Region: GREATER NORTH

4. FROM EMTSHEBENI TO MOLWENI VIA EMEPHINI & GWALA'S HOUSE 12.1 FROM EMTSHEBHENI TAXI RANK ON M25, STRAIGHT TO P138, LEFT DALMEY MAIN ROAD UNTIL EMEPHINI DAM AND RETURN BACK ON THE SAME ROUTE. FROM EMTSHEBHENI TAXI RANK M25, STRAIGHT TO P138 TURNING AT THE INTERSECTION P138 AND MOLWENI ROAD AT GWALA'S HOUSE AND RETURN BACK ON THE SAME ROUTE.



**REGION: ALL** 

200	Province of KwaZulu-Natal		REGION: ALL	
1) A <sub>l</sub>	pplication Number: APP0090046	2)	Gazette Number: LGKZNG13-2017-JUL	
Í ID	pplicant: SP NKUNA D NO. 7304235311080 ssociation: INANDA-CROSSROADS TAXI SSOCIATION	4)	Applicant Address: 37 RONALD RD MONTCLAIR DURBAN KWAZULU NATAL	
	xisting Licence Holder: NOT APPLICABLE DNO. NOT APPLICABLE	6)	4004 Existing Licence Holder Address: NOT APPLICABLE	
7) Ty	ype of application: NEW OPERATING LICENCE	8)	Operating Licence Number: LKNKZN0123396	
9) Ve	ehicle Type: MINIBUS	10)	1 X 15 (SEATED) + 0 (STANDING)	
11) R	egion: GREATER NORTH			
12.1	1. FROM EMTSHEBENI TAXI RANK TO KWAMASI MALANDELA ROAD RIGHT TO CROSSROADS TA			
12.2	2. FROM EMTSHEBENI TAXI RANK TO KWAMASI INTO MUSA ROAD, LEFT INTO JABULA ROAD AN OF JABULA ROAD AND NTOKOZO ROAD.			
12.3	3. FROM EMTSHEBENI TAXI RANK USINING ROUTE TO M25, EMTSHEBHENI TAXI RANK AND TO AREAS DESCRIBED ABOVE TO TONGAAT TAXI RANK PROCEED ALONG NTOKOZO ROAD, RIGHT MUSA ROAD, RIGHT MALANDELA ROAD, INTO HANSLET ROAD, RIGHT ABERDARE DRIVE, RIGHT PHOENIX HIGHWAY, PASS MAHATMA GHANDI MEMORIAL HOSPITAL LEFT R102, TURN RIGHT PHOENIX HIGHWAY, LEFT R102, RIGHT INANDA ROAD, LEFT IRELAND STREET, DROP OFF AT VERULAM TAXI RANK, TURN AROUND AT THE RANK AND PROCEED ON IRELAND STREET, RIGHT INANDA, RIGHT R102, LEFT INTO MARKET LANE AND PROCEED TO TONGAAT TAXI RANK AND RETUIRN BACK ON THE SAME ROUTE. TO VERULAM TAXI RANK PROCEED ALONG NTOKOZO ROAD, RIGHT MUSA ROAD, RIGHT MALANDELA ROAD, RIGHT INTO M25 ALONG M25, LEFT INTO R102, TURN RIGHT PHOENIX HIGHWAY, LEFT INTO R102, RIGHT INANDA ROAD, LEFT TURN IRELAND STREET DROP OFF AT VERULAM TAXI RANK AND RETURN THE SAME ROUTE.			
12.4	4. FROM EMTSHEBENI TO MOLWENI VIA EMEPHINI & GWALA'S HOUSE FROM EMTSHEBHENI TAXI RANK ON M25, STRAIGHT TO P138, LEFT DALMEY MAIN ROAD UNTIL EMEPHINI DAM AND RETURN BACK ON THE SAME ROUTE. FROM EMTSHEBHENI TAXI RANK M25, STRAIGHT TO P138 TURNING AT THE INTERSECTION P138 AND MOLWENI ROAD AT GWALA'S HOUSE AND RETURN BACK ON THE SAME ROUTE.			



LGKZNG13-2017-JUL **REGION: ALL** 

**Application Number: APP0090047** 

3) Applicant: VL NXUMALO ID NO. 6805305470086

Association: INANDA-CROSSROADS TAXI

**ASSOCIATION** 

**Existing Licence Holder:** NOT APPLICABLE **ID NO.** NOT APPLICABLE 5)

Type of application: NEW OPERATING LICENCE 7)

Vehicle Type: MINIBUS TAXI

11) Region: GREATER NORTH

12.1

2) Gazette Number: LGKZNG13-2017-JUL

4) Applicant Address: PO BOX 179 **DONNYBROOK** KWAZULU NATAL

**Existing Licence Holder Address:** 6)

**NOT APPLICABLE** 

8) Operating Licence Number: LKNKZN0123429

10) 1 X 9-16 (SEATED) + 0 (STANDING)

4. FROM EMTSHEBENI TO MOLWENI VIA EMEPHINI & GWALA'S HOUSE FROM EMTSHEBHENI TAXI RANK ON M25, STRAIGHT TO P138, LEFT DALMEY MAIN ROAD UNTIL

EMEPHINI DAM AND RETURN BACK ON THE SAME ROUTE. FROM EMTSHEBHENI TAXI RANK M25, STRAIGHT TO P138 TURNING AT THE INTERSECTION P138 AND MOLWENI ROAD AT GWALA'S HOUSE AND RETURN BACK ON THE SAME ROUTE.



LGKZNG13-2017-JUL

**REGION: ALL** 

1) Application Number: APP0090048

 Applicant: V ZWANE ID NO. 5207060639081

Association: SIZWE TAXI ASSOCIATION

5) Existing Licence Holder: MA ZWANE

**ID NO.** 5105095365088

2) Gazette Number: LGKZNG13-2017-JUL

4) Applicant Address: P.O BOX 1833 NEWCASTLE

2940

6) Existing Licence Holder Address:

P O BOX 50372 OSIZWENI OSIZWENI KWA-ZULU NATAL 2952

2002

7) Type of application: DECEASED TRANSFER AND NEW 8)

OPERATING LICENCE

9) Vehicle Type: MINIBUS

11) Region: AMAJUBA

) Operating Licence Number: LKNKZN0112799

**10)** 1 X 14 (SEATED) + 0 (STANDING)

12.1 1. NEWCASTLE TO JOHANNESBURG

From Newcastle Taxi rank,join Voortrekker Street,left to Kirkland Street,turn left to allen Street,turn left to N11 to R23 until Pienaar Street,turn left to Allen Street,turn left to N11 to R23 until Pienaar Street in Volkrust turn left into R23,pass Greylingstrad,Balfour,turn right into N3,turn into M2,off to Harrow,into Anderson,turn right to Rissik

Street, turn right to Devilliers, turn left into Wanderers, into park City Rank.

Return jouney, depart from ark City Rank, Devilliers Street, turn left Harrison Street, turn right into Commissioner Street, turn left into Simmond Street, into M2 East into N3 and then continue with same route.

Newcastle

12.2 2. NEWCASTLE TO ULUNDI

From Newcastle Taxi Rank join Voortrekker street,turn left into Marchison Street,right into Allen Street,turn left into N11,turn right to join P483,turn right R34,turn left at Blood River to R34 towards Still Water continue towards Vryheid and turn right to join Memoth Road until into Ulundi turn off proceed until Ulundi Taxi Rank and return along the same route.

This gazette is also available free online at www.gpwonline.co.za



**REGION: ALL** 

LGKZNG13-2017-JUL

1) Application Number: APP0090052

3) Applicant: MS MKHWANAZI ID NO. 7101255690082

Association: NDWEDWE & DISTRICT TAXI OWNERS

ASSOC.

5) Existing Licence Holder: NOT APPLICABLE

**ID NO. NOT APPLICABLE** 

6) Existing Licence Holder Address:

Gazette Number: LGKZNG13-2017-JUL

Operating Licence Number: LKNKZN015787

NOT APPLICABLE

**Applicant Address:** 

418554 MZINYATHI

KWA-ZULU NATAL

WARD 3

4000

7) Type of application: NEW OPERATING LICENCE

**10)** 1 X 15 (SEATED) + 0 (STANDING)

8)

2)

4)

9) Vehicle Type: MINIBUS11) Region: GREATER NORTH

## **12.1** ROUTE 1

1. FROM NDWENDWE AND DISTRICT TO EMTSHEBHENI (INANDA SAP) AND RETURN TO DURBAN

1.1 ENYONI: From Enyoni D1613 to junction of P100, P100 to Mtshebheni and return

1.2 EZIMPONDWENI: Road P716 junction with P100 to Mtshebheni and return

1.3 GAWULA: Road D1543, Ngonweni, P100 to Mtshebheni and return
1.4 KWAGOQA/MSILILI: From Kwagoqo D869 to Ezimpondweni on Road

P716 to P100, along Road P100 to Mtshebheni and return
1.5 KWASEME: From Kwaseme, Road D1608 to Road P100, along road
P100 to Mtshebheni and return

1.6 MZINYATHI: From Kwaseme Road D1608 to Mzinyathi and return

1.7 MAKHULUSENI: From Makhuluseni, Unnamed Road, or, D1514 to Mkhuze to Road P715 into Road P100 to Mtshebheni and return

1.8 MANTOBELO: From Mantobelo Road 1538 into RoadP715 to Road P100, along Road P100 to Mtshebheni and return

1.9 MEME: From Meme, Unknown Road becoming Road P1510, along P1510 pass Tafamasi to its junction with Road P100, along P100, along P100 to Mtshebheni and return

1.10 NDWENDWE: From Ndwedwe, Road P715 to its junction with Road P100, along P100 to Mtshebheni and return

1.11 NGOZA: From Ngoza to Mtata on Unnamed Road, return to Road D870, P100, along to Mtshebheni and return

1.12 NJÓBOYINYE: From Njoboyinye on Road P102, becoming Road P100, into Road D1604, becoming Road D1510, Tafamasi, becoming Road P100, along Road P100 to Mtshebheni and return

1.13 SIMAMANE: From Simamane on Road D1513 via Mangangeni on Road D1513 becoming Road P715 into Road P100, along Road P100 to Mtshebheni and return

1.14 KHUSANEA3827 is from D870 to Khusane and then joining D1606 at Phaphama and carries on to P100 at Manyaseni and return



## **12.2** ROUTE 2

 FROM TRANSIT RANK (1.1 TO 14) AT MTSHEBHENI AND MANYASENI TO DURBAN (FORWARD JOURNEY)

From any of the above points of origin (1.1 to 1.14) to Road P100, right into M27, left into MR93/M25, along M25 (KwaMashu Highway)-

- 2.1 Into North Coast Road (R102), pass Cannaught Bridge, into Umgeni Road, right into Leopold Street, right into Warwick Avenue, left into Etna Lane and proceed to Rank No. 420 in Etna Lane.
- 2.2 Into North Coast Road (R102), pass Cannaught Bridge, into Umngeni Road, right into Soldiers' Way, right into Queen Street, right into Field Street and proceed to Rank No. 85 of Field Street.
- 2.3 Into North Coast (R102), pass Cannaught Bridge, into Umngeni Road, into Soldiers' Way, right into Queen Street, right into Field Street, proceed to Rank 85 on Field Street, continue along Field Street, left into Leopold Street, right into Warwick Avenue, left into Etna Lane and proceed to Rank No. 420 on Etna Lane.

#### **12.3** ROUTE 3

## ROUTE VIA THE N3 (WESTERN HIGHWAY)

3.1 From Mtshebheni or Manyaseni Transit Ranks, to Road P100, right into M27, left into MR93/M25, (KwaMashu Highway), along M25, left into Industrial Park Road/Bester's Off Ramp, dropping off passengers, proceed to join M25, along M25, left into Malandela Road off-ramp to drop off passengers, proceed to join M25, along M25, right into the N2, along en N2, left into an on-ramp to the N3, proceed to join the N3, along en N3, into Old Dutch Road, into Alice Street, right into Market Road, right into Leopold Street, right into Warwick Avenue, left into Etna Lane and proceed to Rank No. 420 on Etna Lane.

OR

3.2 Alice Street, right into Soldiers' Way, right into Queen Street, right into Field Street, and proceed to Rank 85 on Field Street.

CONDITIONS: ON FORWARD JOURNEY, PASSENGERS TO BE PICKED UP AND DROPPED OFF FROM THE POINT OF ORIGIN AND ALONG P100 UNTIL HHLOLOHHOLO IS REACHED, THEREAFTER ONLY SETTING DOWN OF PASSENGERS ALONG THE REMAINDER OF THE ROUTE, (M27, M25 R102) UNTIL REACHING THE DESTINATION RANK ON THE RETURN TRIP NO PASSENGERS MAY BE SET DOWN UNTIL REACHING HHLOLOHHOLO.



**REGION: ALL** 

## 12.4 RETURN ROUTE: DURBAN TO MTSHEBHENI AND MANYASENI (1.1 TO 1.14)

- 4.1 From Rank 85 Field Street, into Albert Street, Umgeni Road, into North Coast Road, into KwaMashu Highway 9M25), into MR93, right into M27 pass Emtshebheni Police Station, left into Road P100 and proceed to any of destination points (1.1 to 1.14) above.
- 4.2 From Rank 85 on Field Street, left into Leopold Street, into Canongate Road, into the Western Freeway (N3), right at Spaghetti Junction, int the N2, along the N2, into M27, pass Emtshebheni Police Station, left into P100 and proceed to any destination points (1.1 to 1.14) above.

#### CONDITIONS 1

ON RETURN JOURNEY NO PASSENGERS TO BE SET DOWN ALONG THE ROUTE UNTIL HHOLOHHOLO, BUT PASSENGERS CAN BE PICKED UP ALONG THE ROUTE (R102, M25, M27, P100) UNTIL REACHING HHOLOHHOLO)

#### **CONDITIONS 2:**

- 1. PASSENGERS MAY BE PICKED UP AND/OR SET DOWN ONLY AT DESIGNATED TAXI RANK OR TAXI STOP, WHICH SHALL EXCLUDE BUS STOPS.
- 2. ON THE IN BOUND TRIP DURBAN, NO PASSENGERS MAY BE PICKED UP EN ROUTE FROM ENTERING HHOLOHHOLO, UNTIL REACHING ETNA LANE OR FIELD STREET TAXI RANK.
- 3. ON THE RETURN TRIP TO NDWEDWE, NO PASSENGERS MAY BE SET DOWN UNTIL REACHING HHOLOHHOLO.
- 4. ENTRY OR RANKING ON PRIVATE PROPERTY IS NOT PERMITTED WITHOUT WRITTEN PERMISSION ON THE LANDLORD, A COPY OF WHICH MUST BE SUPPLIED ON THE BOARD.
- 5. WITHOUT HAVING ENTERED INTO AN AGREEMENT WITH OTHER OPERATORS ON A COMMON ROUTE, AS CONTEMPLATED BY SECTION 88(2) (B) OF ACT 22 OF 2000, THE PICKING UP OR SETTING DOWN OF PASSENGERS ON SUCH ROUTE IS NOT PERMITTED. A COPY OF SUCH AGREEMENT MUST BE SUPPLIED TO THE BOARD.
- 6. AT RANKS, WHETHER ON-STREET OR OFF-STREET, ONLY THE TAXIS THAT CAN BE ACCOMODATED IN THE DEMARCATED AREA MAY OCCUPY THE RANK, EXCESS VEHICLES MUST HOLD ELSWHERE AT DESIGNATED AREAS.



LGKZNG13-2017-JUL

REGION: ALL

1) Application Number: APP0090060

3) Applicant: GB MASONDO ID NO. 7409035650080

Association: MAHLABATHINI-ULUNDI TRANS.

**ASSOCIATION** 

5) Existing Licence Holder: MS PHAKATHI

ID NO. 5806205560084

7) Type of application: NORMAL TRANSFER

9) Vehicle Type: MINIBUS

2) Gazette Number: LGKZNG13-2017-JUL

4) Applicant Address: PO BOX 514 ULUNDI 3838

6) Existing Licence Holder Address:

P. O. BOX 7297 ULUNDI 3838

8) Operating Licence Number:

LGKZN0803000627

**10)** 1 X 15 (SEATED) + 0 (STANDING)

11) Region: ZULULAND

12.1 FROM ULUNDI PLAZA TAXI RANK JOIN PRINCESS MAGOGO ROAD AND JOIN R66, PROCEED LEFT ALONG R66 UNTIL JOINING DOKODWENI RAM PLAZA STRAIGHT INTO N3. PROCEED ALONG N3 UNTIL DURBAN, TURN LEFT INTO ALICE STREET AND OFF-LOAD, TURN RIGHT UMNGENI ROAD (R102) AND TURN RIGHT INTO OSBORNE TAXI RANK (DURBAN STATION) OFF-LOAD AND LOAD, PROCEED WITH STAMFORT HILL ROAD AND TURN RIGHT INTO ARGYLE STREET (M4) NORTH COAST, TURN LEFT INTO UMHLANGA RIDGE INTO N2 NORTH OR PROCEED WITH M4 NORTH AND JOIN N2 NORTH AT BALLITO JUNCTION. RETURN TO ULUNDI PLAZA TAXI RANK USING THE SAME ROUTE.

12.2 ULUNDI TO EMPANGENI

FROM ULUNDI PLAZA TAXI RANK JOIN PRINCESS MAGOGO ROAD AND PROCEED TO KIND DINIZULU HIGHWAY (R66) AND JOIN R34 AND TURN INTO BIYELA STREET TO OK TAXI RANK, OFFLOADING AND LOADING, REJOIN R34 TO MAXWELL OLD TAXI RANK LOAD AND OFF-LOAD. RETURN TO ULUNDI PLAZA TAXI RANK USING THE SAME ROUTE.

12.3 ULUNDI TO MELMOTH

FROM ULUNDI PLAZA TAXI RANK JOIN PRINCESS MAGOGO ROAD AND PROCEED TO KIND DINIZULU HIGHWAY (R66) AND JOIN R34, TURN LEFT TO MELMOTH, TURN LEFT INTO VICTORIA STREET INTO MELMOTH TAXI RANK. RETURN TO ULUNDI PLAZA TAXI RANK USING THE SAME ROUTE.

12.4 ULUNDI TO VRYHEID

FROM ULUNDI PLAZA TAXI RANK JOIN PRINCESS MAGOGO ROAD AND PROCEED TO KIND DINIZULU HIGHWAY (R66). TURN LEFT INTO R34 AND PROCEED ALONG THE ROAD INTO VRYHEID AND JOIN CHURCH STREET INTO VRYHEID PLAZA TAXI RANK, OFF-LOAD AND LOAD. PROCEED TO STRETCH CRESCENT STREET DIRECT TO THE RAILWAY STATION TAXI RANK. RETURN TO ULUNDI PLAZA TAXI RANK USING THE SAME ROUTE.

12.5 ULUNDI TO NONGOMA

FROM ULUNDI PLAZA TAXI RANK JOIN PRINCESS MAGOGO ROAD AND PROCEED TO KIND DINIZULU HIGHWAY, TURN RIGHT INTO R66 AND PROCEED TO NONGOMA, OFF-LOAD AND LOAD. RETURN TO ULUNDI PLAZA TAXI RANK USING THE SAME ROUTE.

12.6 ULUNDI TO MANDINI

FROM ULUNDI PLAZA TAXI RANK JOIN PRINCESS MAGOGO ROAD AND JOIN R66, PROCEED UNTIL JOINING R102 AND TURN RIGHT PASSING GINGINDLOVU, TURN RIGHT INTO MANDINI ROAD AND PROCEED TO MANDINI PLAZA TAXI RANK. RETURN TO ULUNDI PLAZA TAXI RANK USING THE SAME ROUTE.

12.7 ULUNDI TO JOHANNESBURG

FROM ULUNDI PLAZA TAXI RANK JOIN PRINCESS MAGOGO ROAD AND JOIN R66 SOUTH, PROCEED AND JOIN R34 NORTH, JOIN N11 NORTH TO R23 PASSING VOLKRUST AND JOIN N3 NORTH AND TURN LEFT INTO VOSLOORUS TAXI RANK, OFFLOAD AND REJOIN N3 NORTH. JOIN M1 NORTH INTO M2 EAST TURNING INTO RISSIK STREET PROCEED AND TURN RIGHT INTO DEVILLIERS STREET AND TURN LEFT INTO WANDERERS STREET, PARK CITY TAXI RANK, OFF-LOAD AND LOAD. RETURN TO ULUNDI PLAZA TAXI RANK USING THE SAME ROUTE.



	12.8	ULUNDI TO NKANDLA			
	l	FROM ULUNDI PLAZA TAXI RANK JOIN PRINCESS MAGOGO ROAD AND JOIN R66 SOUTH AND JOIN R68 NORTH. TURN LEFT INTO NKANDLA ROAD AND PROCEED TO NKANDLA TAXI RANK, OFF-LOAD AND LOAD. RETURN TO ULUNDI PLAZA TAXI RANK USING THE SAME ROUTE.			
	12.9	ULUNDI TO NQUTHU VAI BABANANGO			
		FROM ULUNDI PLAZA TAXI RANK JOIN PRINCESS MAGOGO ROAD AND JOIN R66 SOUTH AND JOIN R68 TO BABANANGO, OFF-LOAD AT BABANANGO TAXI RANK. PROCEED ALONG R68 TO NQUTHU TAXI RANK OFF-LOAD AND LAOD. RETURN BACK TO LILLINDI PLAZA TAXI RANK LISING THE SAME ROLITE			



**REGION: ALL** 

**Application Number: APP0090064** 

Applicant: SW SHABALALA ID NO. 5801085363089

Association: KLIPRIVER TAXI ASSOCIATION

2) Gazette Number: LGKZNG13-2017-JUL

4) Applicant Address: P O BOX 343 LADYSMITH KWAZULU NATAL

Existing Licence Holder: NOT APPLICABLE 5)

**ID NO. NOT APPLICABLE** 

**Existing Licence Holder Address:** NOT APPLICABLE 6)

Type of application: NEW OPERATING LICENCE 7)

1 X 14 (SEATED) + 0 (STANDING)

Operating Licence Number: LKNKZN0110262

Vehicle Type: MINIBUS

11) Region: UTHUKELA

12.1 1.PEACETOWN TO LADYSMITH / LYELL STREET TAXI RANK

From Kirkintulock Taxi Rank, along Kirkintulock Road, load and off load passengers, turn right into Watersmeet Road, via Peacetown, load and off load passengers, Watersmeet Road, turn left into R103, Harrismith Roadf, along R103 Road, turn left into Port Road, along Port Road, turn left into Keate Street, proceed into Alexandra Street, turn right into Lyell Street, turn left into Lyell Street Taxi Rank OR from Port Road into King Street, turn left into Lyell Street, proceed and turn right into Lyell Street Taxi Rank Outbound

8)

From Lyell Taxi Rank, turn left into Queen Street, turn left into Lyell Street, along Lyell Street, turn right into King Street, along King Street, into Port Road OR from Lyell Street Taxi Rank, turn left Queen Street, turn left into Keate Street, turn right into Port Road, turn right into R103 Harrismith Road, turn right into Watersmeet Road into Peacetown, off load and load passengers, proceed along Watersmeet road, turn left into Kirkintulock Road, along Kirkintulock into Kirkintulock Taxi rank

12.2 CHARTER SERVICE:

FROM KLIPRIVER TAXI RANK TO POINTS WITHIN THE PROVINCE OF KWAZULU-NATAL ONLY. NO PICKING UP OR SETTING DOWN OF PASSENGERS EN ROUTE.



## 12.3

## CONDITIONS/RESTRICTIONS

- 1. Passengers may be picked up and/or set down only at designated Taxi Rank or Taxi Stop, which shall exclude Bus Stops.
- 2. On the inbound trip to Durban, Newcastle, Dundee, Colenso, Greytown no passengers may be picked up enroute from leaving the magisterial of Klipriver until reaching the destination rank.
- 3. On the return trip to KKlipriver, no passengers may be set down until reaching the Magisterial District of Klipriver.
- 4. Entry or ranking on private property is not permitted without permission of the Landlord, a copy of which must be supplied to the Board before issue operating licence.
- 5. Without having entered into an agreement with other operators on a common route, as contemplated by section 88 (2) (B) of Act 22 of 2000, the picking up or setting down of passengers on such route is not permitted. A copy of such agreement must be supplied to the Board.
- At ranks, whether on -street or off-street, only the taxis that can be accommodated in the demarcated area may occupy the rank, excess vehicles must hold elsewhere at designated holding areas.
- 7. Rank permits or letters of authority must be produced in respect of all ranks in municipal arrears, in particular major towns and cities.
- 8. The allocation of any route or portion of a route is subject to the condition that it has been approved and allocated in good faith and that such route will be invalid should it transpire that the route or portion thereof will, or has caused conflict due to it having been approved based on incorrect or false information supplied to the Board or as a result of an error. In such instance the operating licence must be returned to the Board for correction.
- 9. The vehicle must be covered by motor vehicle insurance as well as personal liability insurance.



LGKZNG13-2017-JUL

**REGION: ALL** 

**Application Number: APP0090074** 

Applicant: BE GUMEDE 3) ID NO. 6309285649082

Association: QADI-NYUSWA TAXI OWNERS

**ASSOCIATION** 

Existing Licence Holder: NOT APPLICABLE 5) **ID NO. NOT APPLICABLE** 

Type of application: NEW OPERATING LICENCE 7)

Vehicle Type: MINIBUS TAXI

11) Region: DURBAN WEST

2) Gazette Number: LGKZNG13-2017-JUL

4) Applicant Address: P O BOX 452 **BOTHA'S HILL PINETOWN** KWA-ZULU NATAL 3660

**Existing Licence Holder Address:** NOT APPLICABLE 6)

**Operating Licence Number:** 

LGKZN1503000005

10) 1 X 9-16 (SEATED) + 0 (STANDING)

12.1 FROM QADI/NYUSWA RANK ALONG UNNAMED ROADS THROUGH SHELELE, MGOGOZI, MABEDLANA, MLAMBO, MKHIZWANE, EZITHOLENI, MATHEBETHU, MNAMATHA, SHAYAMOYA, SIKHELEKEHLENI, INTO OLD MAIN ROAD PASS VALLEY TRUST, QADI EXTENSION, BOTHA'S HILL, BOTHA'S HILL STATION, PASS KEARSNEY COLLEGE, INTO MKHIZE ROAD, ASSAGAY ROAD, ALONG THE M13 TO HILLCREST TAXI RANK IN INANDA ROAD, RETURN TO THE M13, PASS POLICE STATION, HILDENE, WISTON PARK, GILLETS, MAYTIME CENTRE, KLOOF SHOPPING CENTRE, PROCEED ALONG THE M13 THROUGH FIELD'S HILL TO THE INTERSECTION WITH OLD MAIN ROAD AND RICHMOND ROAD.

8)

TURN LEFT INTO OLD MAIN ROAD IN PINETOWN AND PROCEED TO ANDERSON STREET TAXI RANK AND RETURN TO THE STARTING POINT ALONG THE SAME ROUTE IN THE OPPOSITE DIRECTION.

TURN RIGHT INTO RICHMOND ROAD, LEFT INTO TRAFFORD ROAD, HILLCLIMB ROAD, SUZUKA ROAD, KYALAMI ROAD, CIRCUIT ROAD, MALCOLM ROAD, CLARK ROAD, MOSS ROAD, ALEXANDER ROAD, BACK IN TO RICHMOND ROAD, INTO OLD MAIN ROAD, LEFT INTO ANDERSON STREET INTO ANDERSON TAXI RANK AND RETURN TO THE STARTING POINT ALONG THE SAME ROUTE IN THE OPPOSITE DIRECTION.

2)

4)

6)



**GAZETTE** 

LGKZNG13-2017-JUL

**REGION: ALL** 

Gazette Number: LGKZNG13-2017-JUL

**Application Number: APP0090081** 

Applicant: BE GUMEDE 3) ID NO. 6309285649082

Association: QADI-NYUSWA TAXI OWNERS

**ASSOCIATION** 

Existing Licence Holder: NOT APPLICABLE 5)

7) Type of application: NEW OPERATING LICENCE

Vehicle Type: MINIBUS TAXI

**ID NO. NOT APPLICABLE** 

**Operating Licence Number:** 8)

Applicant Address:

KWA-ZULU NATAL

**NOT APPLICABLE** 

P O BOX 452

3660

**BOTHA'S HILL PINETOWN** 

LGKZN1503000004

10) 1 X 9-16 (SEATED) + 0 (STANDING)

**Existing Licence Holder Address:** 

11) Region: DURBAN WEST

12.1 FROM QADI/NYUSWA RANK ALONG UNNAMED ROADS THROUGH SHELELE, MGOGOZI, MABEDLANA, MLAMBO, MKHIZWANE, EZITHOLENI, MATHEBETHU, MNAMATHA, SHAYAMOYA, SIKHELEKEHLENI, INTO OLD MAIN ROAD PASS VALLEY TRUST, QADI EXTENSION, BOTHA'S HILL, BOTHA'S HILL STATION, PASS KEARSNEY COLLEGE, INTO MKHIZE ROAD, ASSAGAY ROAD, ALONG THE M13 TO HILLCREST TAXI RANK IN INANDA ROAD, RETURN TO THE M13, PASS POLICE STATION, HILDENE, WISTON PARK, GILLETS, MAYTIME CENTRE, KLOOF SHOPPING CENTRE, PROCEED ALONG THE M13 THROUGH FIELD'S HILL TO THE INTERSECTION WITH OLD MAIN ROAD AND RICHMOND ROAD.

TURN LEFT INTO OLD MAIN ROAD IN PINETOWN AND PROCEED TO ANDERSON STREET TAXI RANK AND RETURN TO THE STARTING POINT ALONG THE SAME ROUTE IN THE OPPOSITE DIRECTION.

TURN RIGHT INTO RICHMOND ROAD, LEFT INTO TRAFFORD ROAD, HILLCLIMB ROAD, SUZUKA ROAD, KYALAMI ROAD, CIRCUIT ROAD, MALCOLM ROAD, CLARK ROAD, MOSS ROAD, ALEXANDER ROAD, BACK IN TO RICHMOND ROAD, INTO OLD MAIN ROAD, LEFT INTO ANDERSON STREET INTO ANDERSON TAXI RANK AND RETURN TO THE STARTING POINT ALONG THE SAME ROUTE IN THE OPPOSITE DIRECTION.

9)



**GAZETTE** 

**REGION: ALL** 

LGKZNG13-2017-JUL

**Application Number: APP0090084** 

Applicant: GZ NGCOBO 3) ID NO. 6104045566084

Association: QADI-NYUSWA TAXI OWNERS

**ASSOCIATION** 

**Existing Licence Holder: NOT APPLICABLE** 

**ID NO. NOT APPLICABLE** 

2) Gazette Number: LGKZNG13-2017-JUL

4) **Applicant Address:** PO BOX 558 **BOTHAS HILL** KWA-ZULU NATAL 3660

**Existing Licence Holder Address:** 

NOT APPLICABLE

7) Type of application: NEW OPERATING LICENCE

Vehicle Type: MINIBUS 11) Region: DURBAN WEST 8) Operating Licence Number: LKNKZN0124281

10) 1 X 15 (SEATED) + 0 (STANDING)

#### ROUTE 1 - NYUSWA TO PINETOWN 12.1

from Qadi/Nyuswa Rank along unnamed roads through Shelele, Mgogozi, Mabedlana, Mlambo, Mkhizwane, Ezitholeni, Mathebethu, Mnamatha, Shayamoya, Sikhelekehleni, into Old Main Road pass Valley Trust, Qadi Extension, Botha's Hill, Botha's Hill Station, pass Kearsney College, into Mkhize Road, Assagay Road, along the M13 to Hillcrest Taxi Rank in Inanda Road, return to the M13, pass Police Station, Hildene, Wiston Park, Gillets, Maytime Centre, Kloof Shoppping Centre, proceed along the M13 through Field's Hill to the intersection with Old Main Road and Richmond Road.

## ALTERNATE:

- 1.1 Turn left into Old Main Road in Pinetown and proceed to Anderson Street Taxi Rank and return to the starting point along the same route in the opposite direction.
- 12 Turn right into Richmond Road, left into Trafford Road, Hillclimb Raod, Suzuka Road, Kyalami Road, Circuit Road, Malcolm Road, Clark Road, Moss Road, Alexander Road, back in to Richmond Road, into Old Main Road, left into Anderson Street into Anderson Taxi Rank and return to the starting point along the same route in the opposite direction.

## CONDITIONS:

- 1. Picking up and setting down of passengers en route in both directions subject to agreements in terms of section 88(2)(b) of act 22 of 2000 with affected taxi associations, if applicable.
- 2. No private property may be entered without the written approval of the Landlord.
- 3. Rank permits for each vehicle to be obtained from the affected Municipality.



**REGION: ALL** 

1)	Application Number: APP0090086	2)	Gazette Number: LGKZNG13-2017-JUL		
3)	Applicant: SV SIBIYA ID NO. 5805040556083 Association: LOUSBURG TAXI OWNERS ASSOCIATION	4)	Applicant Address: P O BOX 1548 VRYHEID		
			3100		
5)	Existing Licence Holder: NOT APPLICABLE ID NO. NOT APPLICABLE	6)	Existing Licence Holder Address: NOT APPLICABLE		
7)	Type of application: NEW OPERATING LICENCE	8)	Operating Licence Number: LKNKZN0113565		
9)	Vehicle Type: MINIBUS	10)	1 X 13 (SEATED) + 0 (STANDING)		
11)	Region: ZULULAND				
	Starting point Lousburg Taxi Rank turn right to R69 proceed to Xamu Store picking up and off loading, picking Corronation proceeding to Nkongolwane continue along Vryheid Station joining Church Street, turn Right into Plaz route.	g up a	gain at Gobeni off loading and picking up at ime route,turn Right to Stretch Crescent pass		
12.2	ROUTE2 FROM LOUSBURG TAXI RANK TO PONGOL Starting point Lousburg Taxi Rank turn Right into R69 pr Lindelani,proceed to Nyaliza,Dropping and picking up ald proceed direct to Pongolo Taxi Rank.	oceed	to LWI dropping and picking up at		
12.3	ROUTE3 FROM LOUSBURG TAXI RANK TO NONGOMA Starting point Lousburg Taxi Rank turn Left to R69 picking up Lowi to P293 pass Makwabi dropping and picking up at Tholakele to Dlomodlomo dropping and picking up at Ngomane Left to Nongoma Taxi Rank and back the same route.				
12.4	ROUTE4 LOCAL ROUTES Lousburg Taxi Rank turn Right to R69 left into Unnamed Road to Kwambhele picking up passengers back to Lousburg Taxi Rank.				
12.5	2.5 ROUTE5 Lousburg Taxi Rank Right to R69,Proceeding to Ithala Hotel Back to Lousburg Taxi Rank				
12.6	ROUTE6 Lousburg Taxi Rank Right into R69,Right into Madaka and and back the same route.				
12.7	ROUTE7 Lousburg Taxi Rank right into R69 Left D579 and Right to Sgubudu and back the same way to Lousburg Taxi Rank.				

7)

9)



**GAZETTE** 

LGKZNG13-2017-JUL

**REGION: ALL** 

**Application Number: APP0090097** 

3) Applicant: ZE MSIBI ID NO. 4506030154084

Association: MADADENI TAXI OWNERS ASSOCIATION

Existing Licence Holder: TJ MOLLO

Type of application: NORMAL TRANSFER

**ID NO.** 6304115357089

Vehicle Type: MINIBUS

2) Gazette Number: LGKZNG13-2017-JUL

4) Applicant Address: P.O BOX 20421 NEWCASTLE 2940

**Existing Licence Holder Address:** P.O BOX 6422

> MADADENI KWAZULU-NATAL 2951

**Operating Licence Number:** 

LGKZN0103000649

1 X 15 (SEATED) + 0 (STANDING) 10)

11) Region: AMAJUBA

12.1 FROM KWAHOFINA CANAN SECTION NEW SETTLEMENT HOUSING AND THE RIVERSIDE PROCEED STRAIGHT ON ROAD BETWEEN SECTION 3 AND RIVERSIDE HOUSING AT FOUR WAY STOP PROCEED STRAIGHT VIA METHODIST CHURCH VIA SECTION 1 CLINIC AND TAXI RANK, TURN RIGHT AT SECTION 1 RANK PROCEED STRAIGHT TURN LEFT AT KWAMAVUSO CORNER HOUSE PROCEED STRAIGHT TURN LEFT AT LUTHERAN CHURCH PROCEED STRAIGHT TURN RIGHT AT EMBONGOLWENI CHURCH, VIA BP GARAGE VIA AMAJUBA DISTRICT OFFICE IKHWEZI SECTION AND VIA SAPS STATION MADADENI AT ROBOT TURN RIGHT TO INGAGANE INTERSECTION, TURN RIGHT AT THE ROBOT CROSSING INGAGANE RIVER VIA MATUKUSA NEW TOWNSHIP AT KEYWAY MOTORS (MASTUKUSA) ROBOT PROCEED STRAIGHT VIA RAILWAY STATION KARBOCHEM, TURN LEFT ENTER ROAD N11 AND TURN RIGHT INTO ALLEN STREET TO NEWCASTLE, VIA ARBOR PARK TOWN HOUSES, PROCEED ON ALLEN STREET ENTER NEWCASTLE, TURN LEFT AT KIRKLAND STREET, TURN RIGHT AT VOORTREKKER STREET PROCEED STRAIGHT ACROSS TERMINUS STREET TAXI RANK RETURN WITH SAME ROUTE TO MADADENI TOWNSHIP.TURN RIGHT AT KEYWAY MOTORS ROBOT INTO ALBERT WESSWLS ROAD VIA EMABHODINI(NEWCASLE TEXTILE INDUSTRIES AND HEAVY ENGINEERING INDUSTRY),PROCEED STRAIGHT ENGEN GARAGE VIA FOUR WAY STOP PROCEED STRAIGHT, TURN RIGHT AT ROBOT VIA KARDBRO TESTING STATION, TURN RIGHT ENTER HARDWICK STREET, TURN LEFT AT KINGS HOTEL INTO HARDING STREET PROCEED STRAIGHT, TURN RIGHT AT BP GARAGE AND BRADROWS FURTHERS, INTO ALLEN STREET PROCEED STRAIGHT, TURN LEFT AT KIRKLANDS STREET, TURN RIGHT INTO VOORTRKKER STREET PROCEED STRAIGHT ACROSS TERMINUS STREET ENTER NEWCASTLE

APPROVED TAXI RANK RETURN WITH SAME ROUTE TO MADADENI TOWNSHIP.

12.2 FROM KWABESTER (TURN OFF TO ISCOR), VIA HOSTEL, VIA EGESINI, RIGHT AT ROAD INTERSECTION, RIGHT AT ZENZELE T-JUNCTION (BETWEEN 4 AND 5), VIA WALL TO WALL SHOP, VIA SURGERY, VIA EZINCWADINI, VIA MAZIBUYE TESTING STATION, LEFT OF RIGHT VIA AMAJUBA COLLEGE, VIA MAGISTRATES OFFICE, VIA POLICE STATION, TURN RIGHT AT INGAGANE INTERSECTION AND ROBOT. AT KEYWAY MOORS PROCEED STRAIGHT VIA RAILWAY STATION, VIA KARBOCHEM, TURN LEFT OR ENTER N11 ROAD, TURN RIGHT AT ALLEN STREET, VIA ARBOR PARK, POLICE STATION/NEWCASTLE HIGH SCHOOL, TURN LEFT AT KIRKLAND STREET, TURN RIGHT AT VOORTREKKER STREET PROCEED ACROSS TERMINUS STREET ENTER APPROVED NEWCASTLE TAXI RANK. RETURN WITH SAME ROUTE TO MADADENI TOWNSHIP OR FROM BESTER STOP T-DISJUNCTION (ISCOR PTY LTD), TURN OFF. TURN LEFT AT EMATSHENI AMHLOPHE PROCEED STRAIGHT VIA OLD KZT DEPOT, VIA WORLD OF PRAISE CHURCH, TURN RIGHT AT T-JUNCTION, TURN LEFT AT ROBOT BEER WHOLESALE, ENTER ROAD BETWEEN SECTION 2 EAST AND SECTION 5 WEST, TURN RIGHT PROCEED ON ROAD, VIA SECTION 5, AMAJUBA COLLEGE, MAGISTRATES OFFICE AND POLICE STATION PROCEED TO INGAGANE T JUNCTION, TURN RIGHT TO INGAGANE INTERSECTION. AT KEWWAY MOTORS (MATUKUSA) ROBOT PROCEED STRAIGHT VIA RAILWAY STATION KARBOCHEM, TURN LEFT ENTER ROAD 11 AND TURN RIGHT INTO ALLEN STREET TO NEWCASTLE. VIA ARBOR PARK TOWN HOUSES, PROCEED ON ALLEN STREET ENTER NEWCASTLE, TURN LEFT AT KIRKLAND STREET, TURN RIGHT AT VOORTREKKER STREET PROCEED ACROSS TERMINUS STREET ENTER APPROVED NEWCASTLE TAXI RANK. RETURN WITH SAME ROUTE TO MADADENI TOWNSHIP.



LGKZNG13-2017-JUL

**REGION: ALL** 

- 12.3 FROM N SECTION TAXI RANK KWANYEMBE, TURN RIGHT ENTER P SECTION ENTER ROAD FROM P1 STOP, VIA POST BOX, TURN LEFT AT STAFFORD CLINIC OR RIGHT. TURN RIGHT ENTER M SECTION. TURN RIGHT AT ROAD INTERSECTION VIA DEDANGIFUNDE HIGH SCHOOL, TURN LEFT MUZIKAYISE JUNIOR PRIMARY, TURN RIGHT ENTER L SECTION STRAIGHT TURN LEFT ON ROAD BETWEEN SECTION 7 AND SECTION 6 TO MADADENI BREWERY VIA VIRGINIA SUPERMARKET, VIA MADADENI LIGHT INDUSTRIES, VIA BINDA HARDWARE MOYOMUHLE TAXI RANK AND COMMUNITY CENTRE. AT ROBOT TURN RIGHT ENTER MAIN ROAD P483 FROM NEWCASTLE TO OSIZWENI, BUFFALO FLATS AND UTRECHT TO NEWCASTLE AT INGAGANE ROBOT CROSS-OVER INGAGANE RIVER TURN LEFT AT KEYWAY MOTORS ROBOT INTO ASIPHEPHE ROAD ENTER ALBERT WESSELS ROAD. VIA LIGHT AND TEXTILE INDUSTRIES EMABHODINI TO NEWCASTLE VIA PROTECTION SERVICE TURN RIGHT ALLEN STREET PROCEED TURN LEFT AT KIRKLAND STREET, TURN RIGHT AT VOORTREKKER STREET PROCEED ACROSS TERMINUS STREET, ENTER APPROVED NEWCASTLE TAXI RANK. RETURN WITH SAME ROUTE TO MADADAENI TOWNSHIP.
- 12.4 FROM R-SECTION TAXI RANK R826 HOUSE RIGHT, ENTER ROAD BETWEEN R-SECTION AND SECTION 6, TURN LEFT RASTA PAZZA SHOP, STRAIGHT, VIA ZENZELE SHOPPING COMPLEX, VIA MADADENI HOSPITAL, TURN RIGHT AT INTERSECTION, VIA CRIPPLE CENTRE AND VIA CIRCUIT OFFICE, VIA AMAJUBA TECHNOLOGY CENTRE, TURN LEFT ENTER SECTION 2, VIA AMAJUBA COLLEGE, VIA MAGISTRATES OFFICES AND MADADENI POLICE SERVICE, TURN LEFT AT INGAGANE INTERSECTION ROBOT ROAD 483, VIA MATUKUSA NEW SETTLEMENT, AT AMATUKUSA ROBOT, TURN RIGHT INTO ASIPHEPHE ROAD, PROCEED STRAIGHT ENTER ALBERT WESSELS ROAD, VIA EMABHODINI TEXTILE AND LIGHT INDUSTRIES.

ALTERNATIVE ROUTE

FROM EGESINI SECTION 7 R VIA KHULAKAHLE CRÈCHE, VIA MCEBOWOLWAZI PRIMARY SCHOOL, TURN RIGHT AT MCEBOWOLWAZI PRIMARY SCHOOL, TURN LEFT AT L POST OFFICE BOX, TURN LEFT AT HOUSE L597, TURN RIGHT AT MAZULU HIGH SCHOOL, TURN LEFT AT ZENZELE SUPERMARKET, VIA MADADENI HOSPITAL, TURN RIGHT AT ROAD INTERSECTION, VIA CRIPPLE CENTRE, VIA EDUCATION CIRCUIT OFFICE, VIA AMAJUBA TECHNOLOGY, TURN LEFT, ENTER SECTION 2 ROAD, VIA AMAJUBA COLLEGE, VIA MAGISTRATES OFFICE AND SAPS STATION, PROCEED STRAIGHT, VIA IKHWEZI STATION, TURN RIGHT AT ASIPHEPHE ROAD, ENTER ALBERT WESSELS ROAD, VIA AMABHODINI PROCEED STRAIGHT, VIA PROTECTION SERVICES, TURN RIGHT, ENTER ALLEN STREET, PROCEED STRAIGHT, TURN LEFT AT KIRKLAND STREET, TURN RIGHT AT VOORTREKKER STREET, PROCEED ACROSS TERMINAL STREET, ENTER NEWCASTLE APPROVED TAXI RANK AND RETURN WITH SAME ROUTE TO MADADENI SECTION.

- LISTER FARM/SIZANANI SCHOOL GRAVEL ROAD, VIA SIZAMOKUHLE PRIMARY, VIA FAMILY PACK STORE, TURN RIGHT STRAIGHT, ACROSS THE THEKU RIVER/BUTHELEZI SHOP 1087, VIA HLONIPHANI REST ON THE RIGHT, ENTER P 1 SECTION (MTN ARIAL) BUHLEBOMSHADO SHOP, TURN LEFT AT MKHULUKHULU STORE, TURN RIGHT AT KUSAKUSA/SOMETHING XM SECTION, VIA EYAKHO COMPLEX GO STRAIGHT VIA EKUPHAKAMENI STORE, TURN LEFT AT LOKOTHWAYO BRICK BLOCKS, TURN RIGHT AT EKHAMDUZE LIQUOR STORE L SECTION, VIA MADODA BUTCHERY AND CAFÉ ENTERPRISE, TURN RIGHT AT MADADENI BREWERY VIA VIRGINIA SUPERMARKET, VIA MADADENI LIGHT TEXTILE INDUSTRIES, VIA BINDA BUILDING MATERIAL SUPPLY STORE, STRAIGHT MOYOMUHLE TAXI RANK VIA COMMUNITY CENTRE. AT ROBOT TURN RIGHT ENTER MAIN ROAD FROM NEWCASTLE TO OSIZWENI UTRECHT- STRAIGHT ACROSS INGAGANE RIVER ROBOT TO THE NEXT ROBOT VIA KEYWAY MOTORS, RETURN RIGHT TO ALBERT WESSELS DRIVE OR STRAIGHT, VIA RAILWAY STATION KARBOCHEM OFF-RAMP, TURN LEFT ENTER N11 ABOUT 1 KILOMETER DRIVE TURN RIGHT INTO ALLEN STREET, VIA ARBOR PARK STRAIGHT INTO TOWN (ALLEN STREET) TURN LEFT AT KIRKLAND STREET, TURN RIGHT AND DRIVE ACROSS STREET ENTER APPROVED NEWCASTLE TAXI RANK.
- 12.6 FROM NEWCASTLE TAXI RANK AND FROM MADADENI SECTION 6 TO VRYHEID FROM NEWCASTLE TAXI RANK IN NEWCASTLE PROCEED STRAIGHT ACROSS TERMINUS STREET, INTO VOORTREKKER STREET, TURN LEFT AT KIRKLAND STREET, TURN RIGHT AT ALLAN STREET (MAIN STREET) PROCEED STRAIGHT VIA ARBOR PARK SUBURBS, TURN LEFT ENTER N11 ROAD PROCEED STRAIGHT, TURN RIGHT INTO P483 PROCEED STRAIGHT TURN LEFT AT CAVERN ROBOT TO (PICK UP POINT) SECTION 6 RETURN THE SAME ROAD TO CAVERN ROBOT, TURN LEFT AT ROBOT, ENTER P483 ROAD, VIA OSIZWENI TO UTRECHT, TURN RIGHT AT UTRECHT ROAD INTERSECTION ENTER R34 ROAD PROCEED.
- 12.7 NEWCASTLE TO ESTCOURT.
  FROM NEWCASTLE APPROVED TAXI RANK, TURN RIGHT AT VOORTREKKER, TURN LEFT TO KIRKLAND STREET, TURN RIGHT ENTER ALLEN STREET, TURN RIGHT TO N11, TURN LEFT TO HELPMEKKAR, TURN TO PETERS ROAD, TURN RIGHT TO COLENSE ROAD, TURN LEFT TO R103, ENTER ALEXANDRA ROAD, TURN RIGHT TO HARDING STREET ENTER APPROVED ESTCOURT TAXI RANK. RETURN WITH THE SAME ROUTE TO NEWCASTLE.



12.8 NEWCASTLE TO LADYSMITH.

FROM NEWCASTLE APPROVED TAXI RANK PROCEED ACROSS TERMINUS STREET ENTER VOORTREKKER STREET TURN LEFT AT KIRKLAND STREET, TURN RIGHT ENTER ALLEN STREET, TURN RIGHT TO N11 JOIN CRAWCHAW STREET, TURN LEFT ENTER LADYSMITH APPROVED TAXI RANK RETURN WITH THE SAME ROUTE TO NEWCASTLE.

12.9 NEWCASTLE TO PITERMARITZBURG.

FROM NEWCASTLE APPROVED TAXI RANK PROCEED ACROSS TERMINUS STREET, ENTER VOORTREKKER STREET, TURN LEFT TO KIRKLAND STREET, TURN RIGHT ENTER ALLEN STREET, TURN LEFT TO N11, TURN LEFT TO HELPMEKKAR ROAD, TURN RIGHT TO PETERS ROAD THROUGH INDUSTRIAL, TURN RIGHT TO COLENSO ROAD, TURN RIGHT TON3, TURN LEFT TO CHURCH STREET, TURN LEFT TO EAST STREET ENTER PIETERMARITZBURG APPROVED TAXI RANK. RETURN WITH THE SAME ROUTE TO NEWCASTLE.

12.10 NEWCASTLE TO DURBAN.

FROM NEWCASTLE APPROVED TAXI RANK, PROCEED ACROSS TERMINUS STREET, TURN RIGHT AT VOORTREKKER STREET, TURN LEFT INTO KIRKLAND STREET, TURN RIGHT ENTER ALLEN STREET PROCEED STRAIGHT, TURN RIGHT TO N11, TURN LEFT TO HELPMEKKAR, TURN RIGHT TO PETERS ROAD, TURN RIGHT TO COLENSO ROAD, TURN LEFT TO R103, TURN LEFT TO N3, TURN LEFT TO ALICE STREET, TURN LEFT TO ALBERT ROAD, TURN RIGHT TO MNGENI ROAD ENTER APPROVED DURBAN TAXI RANK CORNER OF UMNGENI ROAD AND OSBORN ROAD. RETURN WITH THE SAME ROUTE TO NEWCASTI F

- 12.11 FROM MADADENI SHOPRITE SHOPPING CENTRE TO ALL SECTIONS WITHIN MADADENI TOWNSHIP. PICK AND DROP TO AND FROM AND TURN TO MADADENI SHOPRITE SHOPPING CENTRE.
- 12.12 NEWCASTLE TAXI RANK TO NEWCASTLE TOWNLANDS.
  FROM TAXI RANK INTO TERMINUS STREET TURN LEFT AT VOORTREKKER STREET TURN LEFT INTO KIRKLAND STREET, TURN LEFT INTO ALLEN STREET, PROCEED STRAIGHT TURN RIGHT AT DRAKENSBURG DRIVE PROCEED STRAIGHT, VIA MONTE VISTA, TURN LEFT INTO AQUAMARINE DRIVE, TURN RIGHT INTO AMETHYST ROAD PROCEED STRAIGHT TURN RIGHT AT DRAKENSBURG DRIVE, TURN LEFT INTO VICTORIA ROAD PROCEED STRAIGHT VIA AMAJUBA LODGE, CHECKERS SHOPPING CENTRE, TURN RIGHT AT ROBOT INTO ALLEN STREET PICK AND DROP TO AND FROM. RETURN WITH SAME ROUTE TO NEWCASTLE TAXI RANK.
- 12.13 NEWCASTLE TO EMPANGENI.

FROM MADADENI SECTION 6 AND NEWCASTLE TAXI RANK. FROM NEWCASTLE TAXI RANK PROCEED ACROSS TERMINUS STREET INTO VOORTREKKER STREET, TURN LEFT AT KIRKLAND STREET, TURN RIGHT AT ALLEN STREET PROCEED STRAIGHT VIA ARBOR PARK SUBURB, TURN LEFT INTO N11 ROAD PROCEED STRAIGHT TURN RIGHT TO P483 ROAD VIA BLAAUBOSCH OSIZWENI TO UTRECHT, TURN RIGHT AT UTRECHT ROAD INTERSECTION ENTER R34 ROAD PROCEED STRAIGHT TURN LEFT AT BLOODRIVER ENTER R33 ROAD AND R34 PROCEED STRAIGHT VIA STILWATER BP GARAGE ON ROAD TO VRYHEID, TURN RIGHT AT CROSS ROADS BEFORE ENTERING VRYHEID PROCEED ON R34 ROAD VIA VRYHEID PROCEED STRAIGHT VIA MELMOTH, TURN LEFT AT ENKWALINI NDUNDULU AREA PROCEED STRAIGHT ON R34 ENTER EMPANGENI MAIN ROAD TURN RIGHT AT BOXER SHOPPING CENTER ENTER ?A? TAXI RANK EMPANGENI, RETURN SAME ROUTE TO MADADENI SECTION 6 NEWCASTLE.

12.14 NEWCASTLE TO NORMANDIEN.

FROM NEWCASTLE TAXI RANK EXIT WITH TERMINUS STREET TURN LEFT WITH SUTHERLAND STREET TURN RIGHT WITH SCOTT STREET TO LENNOXTON WITH ROAD P39 TO NORMANDIEN PICK AND DROP RETURNING USING SAME ROUTE.

12.15 NEWCASTLE TO DUNDEE.

FROM NEWCASTLE APPROVED TAXI RANK PROCEED ACROSS TERMINUS STREET, ENTER VOORTREKKER STREET TURN LEFT TO KIRKLAND STREET, TURN RIGHT ENTER ALLEN STREET, PROCEED TURN LEFT TO N11 PROCEED STRAIGHT TURN LEFT TO R621 VIA NDH ENTER PROCEED STRAIGHT VIA HUTTERNSPRUT TURN LEFT TO DUNDEE ENTER LANDMAN STREET TURN LEFT ENTER DUNDEE APPROVED TAXI RANK RETURN WITH SAME ROUTE TO NEWCASTLE.



LGKZNG13-2017-JUL REGION: ALL

- 12.16 FROM MADADENI LIBRARY AND COMMUNITY HALL, TURN LEFT INTO BEER WHOLESALE, TURN RIGHT AT ROBOT, AND PROCEED TO AMAJUBA COLLEGE, MAGISTRATE OFFICE. OR FROM MADADENI LIBRARY, TURN RIGHT TO ROAD INTERSECTION BETWEEN SECTION 2 AND 3, TURN LEFT TO KWASBALI TAVERN (BETWEEN 2 AND 3), TURN LEFT METHODIST CHURCH, PROCEED TO SECTION 1 CLINIC, KHUZANI SHOPPING CENTRE, PROCEED STRAIGHT TO BP GARAGE, AMAJUBA DISTRICT MUNICIPALITY OFFICE, IKHWEZI SECTION/POLICE STATION, TURN RIGHT AT ROBOT, TURN RIGHT TO INGAGANE ROAD INTERSECTION. TURN RIGHT AT THE ROBOT CROSSING INGAGANE RIVER TO MATUKUSA NEW TOWNSHIP AT KEYWAY MOTORS (MATUKUSA) ROBOT PROCEED STRAIGHT TO RAILWAY STATION KARBOCHEM. TURN LEFT ENTER ROAD N11 AND RIGHT INTO ALLEN STREET TO NEWCASTLE INTO ARBOR PARK TOWN HOUSES, PROCEED ON ALLEN STREET ENTER NEWCASTLE. TURN LEFT AT KIRKLAND STREET, TURN RIGHT AT VOORTREKKER STREET PROCEED ACROSS TERMINUS STREET ENTER APPROVED NEWCASTLE TAXI RANK. RETURN WITH THE SAME ROUTE TO MADADENI TOWNSHIP
- 12.17 FROM MADADENI HIGH SCHOOL, TURN RIGHT AT EMATSHENI AMHLOPHE TO ENYOKENI SECTION 3, TURN LEFT VODACOM CONTAINERS TO BHEKUKUPHIWA RESTAURANT, LEFT AT EHASHINI STOP TO ST JOHN CHURCH, TURN RIGHT TOWARDS SHOPRITE CENTRE, RIGHT AT CLINIC NO.7, TO KWASBALI TAVERN, TURN LEFT AT METHODIST CHURCH, TO CLINIC NO.1 AT SECTION 1 TO SECTION1, TURN LEFT AT BP GARAGE, TO AMAJUBA MUNICIPALITY OFFICE, INTO IKHWEZI SECTION, TO MADADENI POLICE STATION, TURN RIGHT AT ROBOT, RIGHT AT INGAGANE INTERSECTION ROBOT, ENTER ROAD 0483 FROM UTRECHT, OSIZWENI TO NEWCASTLE, TURN RIGHT AT KEYWAY MOTORS TO EMABHODI, PROTECTION SERVICE TURN ENTER RIGHT ALLEN STREET AT KEYWAY MOTORS PROCEED STRAIGHT, INTO RAILWAY STATION, KARBOCHEM OFF-RAMP TURN LEFT ENTER N11, TURN RIGHT AT ALLEN STREET TO NEWCASTLE, PROCEED ON ALLEN STREET, TURN LEFT AT KIRKLAND STREET, TURN RIGHT AT VOORTREKKER STREET, PROCEED ACROSS TERMINUS STREET ENTER APPROVED NEWCASTLE TAXI RANK. RETURN WITH SAME ROUTE TO MADADENI TOWNSHIP

.ALTERNATE: ROUTE

STARTING POINT SAME AS ABOVE BUT AT KEYWAY MOTORS PROCEED STRAIGHT, TO RAILWAY STATION, TO KARBOCHEM OFF-RAMP, TURN LEFT ENTER N11, TURN RIGHT AT ALLEN STREET TO NEWCASTLE, PROCEED STRAIGHT INTO ARBOR PARK SUBURBS PROCEED ALONG TERMINUS STREET ENTER NEWCASTLE APPROVED TAXI RANK. RETURN SAME ROUTE TO MADADENI TOWNSHIP.

- FROM ZENZELE SHOPPING CENTRE, TURN RIGHT AT MADADENI HOSPITAL, TURN LEFT AT THOKOZA SHOPPING CENTRE, TURN RIGHT AT SCHOOL FOR DEAF, TURN LEFT CLINIC NO.5, SECTION5, VIA NTOBEKO L. P. SCHOOL, TURN LEFT OR RIGHT AMAJUBA COLLEGE, VIA MAGISTRATE OFFICE, VIA POLICE STATION, TURN RIGHT TO INGAGANE INTERSECTION, TURN RIGHT AT THE ROBOT CROSSING INGAGANE RIVER, VIA MATUKUSA NEW TOWNSHIP. AT KEWAY MOTORS (MATUKUSA) ROBOT TURN RIGHT AT INTERSECTION BETWEEN 5 AND 2 TOWARDS BEER WHOLESALE, TURN LEFT AT ROBOT, PROCEED. TURN LEFT AT CLINIC 3 SECTION 3 VIA KWASIBALI TAVERN, TURN LEFT AT METHODIST, VIA SECTION I, VIA AMAJUBA DISTRICT OFFICE, VIA KHUZANI SHOPPING CENTER, LEFT AT BP GARAGE. VIA MAGISTRATE VIA AMAJUBA DISTRICT, VIA IKHWEZI SECTION, TURN RIGHT AT MADADENI POLICE STATION ROBOT, PROCEED STRAIGHT TURN RIGHT INTO P483 ROAD TO MATUKUSA NEW SETTLEMENT (PICK AND DROP) PROCEED STRAIGHT, TURN AT KEWAY MOTORS INTO ASIPHEPHE ROAD PROCEED STRAIGHT ENTER ALBERT WESSELS DRIVE TO NEWCASTLE TEXTILE INDUSTRIES OFFLOAD AND LOAD ALL AROUND TEXTILE INDUSTRIES OR RETURN WITH SAME ROUTE TO MADADENI APPROVED TAXI RANK. PROCEED TURN LEFT AT CLINIC 3 SECTION 3 VIA KWASBALI TAVERN, LEFT AT METHODIST, VIA SECTION 1, VIA AMAJUBA DISTRICT OFFICE, VIA KHUZANI SHOPPING CENTER, LEFT AT BP GARAGE VIA MAGISTRATES OFFICE VIA AMAJUBA DISTRICT VIA IKHWEZI SECTION, RIGHT AT MADADENI POLICE STATION ROBOT, PROCEED TO NEWCASTLE OR RETURN WITH SAME ROUTE TO APPROVED CHECKERS TAXI RANK.
- FROM BREWERY (SORGHUM BEER) TOWN MILES TAVERN (KWAMSIMANGO), TURN LEFT AT BREWERY, VIA ITHALA INDUSTRIAL SITE AT SECTION 6, TURN RIGHT ACROSS ROAD MOYOMUHLE TAXI RANK, TURN RIGHT AT KWADLAMINI CORNER HOUSE BETWEEN HOSPITAL AND SECTION 6, PROCEED STRAIGHT, TURN LEFT ZENZELE SHOPPING CENTER AT SECTION 5, PROCEED BETWEEN SECTION5 AND MADADENI HOSPITAL. TURN RIGHT AT ROAD INTERSECTION SHORT HOMES. VIA CRIPPLE CENTRE VIA EDUCATION (OFFICE CIRCUIT OFFICE) ROAD BETWEEN SECTION 5 OPENING VELD, VIA AMAJUBA TECHNOLOGY CENTRE, LEFT ENTER ROAD FROM OLD KZT DEPOT, BEER WHOLESALER, VIA AMAJUBA COLLEGE, VIA MAGISTRATE OFFICE PROCEED STRAIGHT TO INGAGANE RIVER, VIA MATUKUSA NEW TOWNSHIP. AT KEWAY MOTORS (MATUKUSA) ROBOT PROCEED STRAIGHT VIA RAILWAY STATION, KARBOCHEM, TURN LEFT ENTER ROAD N11 AND RETURN RIGHT INTO ALLEN STREET TO NEWCASTLE, VIA ARBOR PARK TOWN HOUSES, PROCEED ON ALLEN STREET ENTER NEWCASTLE, TURN LEFT AT KIRKLAND STREET, TURN RIGHT AT VOORTREKKER STREET, PROCEED ACROSS TERMINUS ENTER APPROVED NEWCASTLE TAXI RANK. RETURN WITH SAME ROUTE TO MADADENI TOWNSHIP.



## 12.20 JOBSTOWN / EMASONDEZA ROUTE.

FROM KWADANISA STOP JOBSTOWN, TURN RIGHT ON ROAD D1335, VIA ZUKA TRUST FARM, TURN LEFT JOBSTOWN SCHOOL AND ISIKHALISEZWE S. PRIMARY SCHOOL, PROCEED ACROSS THEKU RIVER, VIA MASKRAAL PROCEED STRAIGHT, ENTER SECTION MADADENI, TURN RIGHT AT ISCOR HOSTEL, VIA ISCOR HOSTEL (INGQAYI HOSTEL) PROCEED STRAIGHT TURN LEFT AT EMATSHENI AMHLOPHE, TURN RIGHT AT CORNER HOUSE KWAMDLALOSE PROCEED STRAIGHT TURN LEFT SHOPRITE CHECKERS ENTER CHECKERS APPROVED TAXI RANK OFF-LOAD AND RETURN WITH SAME ROUTE TO MASONDEZA. ALTERNAIVE ROUTE FROM KWAMDLALOSE CORNER HOUSE PROCEED STRAIGHT VIA CHECKERS SHOPPING CENTER, VIA SECTION 2 CLINIC, TURN RIGHT AT ROAD INTERSECTION PROCEED STRAIGHT VIA KWASIBALI TURN LEFT AT METHODIST CHURCH PROCEED STRAIGHT VIA SECTION 1 TAXI RANK VIA EKHUZANI, VIA EMBONGOLWENI, VIA BP GARAGE, VIA IKHWEZI SECTION, VIA MADADENI POLICE STATION AT THE ROBOT TURN LEFT PROCEED STRAIGHT ENTER MAGISTRATE AND WELFARE OFFICE PARKING AND LOAD / OFFLOAD. RETURN THE SAME ROUTE TO MADADENI CHECKERS.

## 12.21 SIBHASHA (KILBARCHAN).

FROM NEWCASTLE TAXI RANK, TURN LEFT INTO TERMINUS STREET, TURN RIGHT AT VOORTREKKER STREET, TURN LEFT AT KIRKLAND STREET, AND TURN RIGHT AT ALLEN STREET.

#### ALTERNATIVE.

FROM NEWCASTLE TAXI RANK, TURN RIGHT AT TERMINUS STREET, TURN LEFT AT SUTHERLAND STREET, TURN LEFT AT HOSPITAL VIA PROVINCIAL HOSPITAL NEWCASTLE PRISON TURN RIGHT INTO ALLEN STREET, PROCEED TURN RIGHT INTON11 LADYSMITH ROAD, TURN RIGHT TO INDIAN VILLAGE RETURN SAME ROUTE ACROSS N11, LEFT INTO KILBARCHEN VILLAGE, TURN LEFT AT 4TH AVENUE RETURN SAME ROUTE TURN LEFT INTO INGAGANE ROAD, TURN LEFT TO KILBARCHEN GOLF CLUB RETURN SAME ROUTE TURN LEFT, AT BUTHELEZI STREET VIA OLD POWERSTATION. PROCEED STRAIGHT INTO INGAGANE TOWNSHIP TURN LEFT INTO INGAGANE CLUB INTO 3RD AVENUE AT INGAGANE TOWNSHIP OFFICE RETURN WITH SAME ROUTE TO MADADENI.

## ALTERNATIVE.

ROUTE FROM NEWCASTLE TAXI RANK PROCEED ACROSS TERMINUS STREET, TURN LEFT AT VOORTREKKER STREET, TURN RIGHT AT KIRKLAND STREET, PROCEED STRAIGHT TURN LEFT AT SUTHERLAND STREET VIA PICK N PAY SHOPPING CENTER VIA TECHNIKON SA. TURN LEFT AT HOSPITAL STREET PROCEED STRAIGHT TURN RIGHT ALLEN STREET VIA ARBOR PARK SUBURB, TURN LEFT ENTER N11 TURN RIGHT INTO P483 ROAD TO MADADENI, OSIZWENI AND UTRECHT, TURN RIGHT KARBOCHEM VIA KARBOCHEM PROCEED STRAIGHT VIA ROY POINT CEMETERY, PROCEED STRAIGHT ENTER VEZIBUHLE SETTLEMENT (KNOWN AS EMPONGPONGWENI) RETURN WITH THE SAME ROUTE TO NEWCASTLE APPROVED TAXI RANK. ALTERNATIVE TO ROUTE 11TURN RIGHT TO BALLANGEIGCH AND RETURN AND TURN LEFT TO VEZIBUHLE.



LGKZNG13-2017-JUL

**REGION: ALL** 

12.22 FROM MADADENI TO OSIZWENI TOWNSHIP FROM MAGISTRATE OFFICE, MADADENI TOWNSHIP, TURN LEFT ENTER ROAD BETWEEN SECTION 2 AND MUNICIPALITY OFFICES. TURN RIGHT AT BP GARAGE PROCEED STRAIGHT VIA IMBONGOLWENI CHURCH, VIA KHUZANI SHOPPING CENTRE VIA METHODIST CHURCH. SECTIONS 1 PROCEED STRAIGHT AT FOUR WAY STOP ON ROAD BETWEEN RIVERSIDE HOUSES AND SECTION 3 TURN RIGHT AT KWAMABOYA. VIA EHASHINI STOP. VIA ST HOHN CHURCH, TURN RIGHT AT CHECKERS SHOPPING CENTER VIA CLINIC SECTION 3, TURN LEFT AT CLINIC, AND PROCEED VIA MADADENI LIBRARY, VIA BEER WHOLESALE DEPORT, VIA MAZIBUYE TESTING STATION. PROCEED STRAIGHT, AT ZENZELE SHOPPING CENTER, TURN RIGHT AND TURN LEFT VIA MADADENI HOSPITAL ROAD BETWEEN SECTION 6 AND MADADENI HOSPITAL, TURN LEFT AT AMAZULU HIGH SCHOOL, TURN RIGHT AT ROAD INTERSECTION (ROAD BETWEEN SECTION 6 AND SECTION7), VIA MADODA SHOPPING ENTERPRISE, TURN RIGHT AT MADADENI BREWERY VIA MOYOMUHLE TAXI RANK, TURN LEFT AT THE ROBOT ENTER ROAD TO OSIZWENI AND UTRECHT VIA NINE MILE STOP. VIA BLAAUBOSCH AREA, TURN RIGHT AT EMPANGENI, TURN LEFT ENTER OSIZWENI TOWNSHIP (SOUTH), PROCEED STRAIGHT VIA QHUBIMFUNDO S. P. SCHOOL AND VIA XOLANI HIGH SCHOOL. TURN RIGHT AT KWAMASHU STOP. TURN LEFT AT MPHAZIMA RESTAURANT AND HLANGANANI SHOPPING CENTRE, PROCEED STRAIGHT, TURN RIGHT AT ROAD INTERSECTION VIA OSIZWENI BUSINESS ARE, VIA POST OFFICE (OSIZWENI) AND S.A.P.S. STATION, TURN LEFT PROCEED STRAIGHT TO TOP TANK, TURN LEFT KWAMBHOKO (SAND SUPPLY DEPORT) VIA LONG HOMES HOUSING, TURN RIGHT AT MATSHEKETSHENI SECTION, VIA KWA BOB SHOPPING CENTRE, AND MASKOPHASINI, TURN LEFT AT DEPOT. ON THE THIRD ROAD FROM KHUZANI SHOPPING CENTRE, TURN RIGHT VIA KWAMAKHANYA SHOPPING CENTER, TURN RIGHT AT KWA VILAKAZI CORNER HOUSE, VIA 5 STAR CENTRE AND FIRE STATION OSIZWENI, AND TURN RIGHT AT T.V. LIQUOR STORE. PROCEED STRAIGHT VIA KAKALASPAN AREA (RURAL AREA) VIA MILLENNIUM CASH STORE. EMPOMPINI RETURN SAME ROUTE TO MADADENI TOWNSHIP.

## 12.23 IMPONDO/BAHLOKAZI.

FROM NEWCASTLE APPROVED TAXI RANK, TURN RIGHT AT TERMINUS STREET, TURN LEFT AT GURTHERLAND STREET, TURN RIGHT AT SCOTTS STREET, VIA PICK N PAY SHOPPING CENTRE, PROCEED STRAIGHT VIA CAPRICORNA HOTEL, ENTER BOUNDARY STREET AT LENOXTON TOWNSHIP, PROCEED VIA CALTEX GARAGE (PETROL), VIA RICHVIEW CIVIC HALL, VIA BABS SCRAP YARD, VIA NCANDU COMBINED SCHOOL, TURN LEFT AT CHEMSFORD ROAD, VIA FARMERS ASSOCIATION AUCTION SALE, TURN RIGHT TO ROAD D502 TO EKUSENI YOUTH DEVELOPMENT CENTRE, ENTER CHEMPSFORD ROAD, PROCEED STRAIGHT. AT CHEMPSFORD DAM, TURN RIGHT INTO ROAD R621 TO BAHLOKAZI HIGH SCHOOL. RETURN WITH THE SAME ROAD R621 FROM HAIGH SCHOOL VIA CHEMSFORD WATER WORKS. RETURN WITH THE SAME ROUTE FROM GIJIMA SCHOOL R621, TURN RIGHT AT CHELMSFORD DAM. RETURN WITH THE SAME ROUTE TO NEWCASTLE APPROVED TAXI RANK.

## 12.24 MADADENI TO NEWCASTLE.

FROM P1 SECTION 7(P) PROCEED STRAIGHT TO KWAMAKHULUKHULU SUPERMARKET, TURN LEFT AT THE CORNER PROCEED STRAIGHT, TURN RIGHT ENGULUBENI OR KUSAKUSA ENTER M-SECTION 7, VIA EYAKHO SHOPPING COMPLEX PROCEED STRAIGHT VIA EKHAMDUZE STORE, TURN LEFT AT LOKOTHWAYO BRICK & TILE SUPPLY, TURN RIGHT AT EKHAMDUZELIQUOR STORE ENTER L SECTION PROCEED, STRAIGHT TURN RIGHT, AT INTERSECTION, ENTER ROAD BETWEEN SECTION 7 (L0 AND SECTION 6, TURN LEFT PROCEED STRAIGHT, VIA AMAZULU HIGH SCHOOL, TURN LEFT AT EYETHU MOTORS SPARES. PROCEED STRAIGHT ON ROAD BETWEEN MADADENI HOSPITAL AND SECTION 6. TURN LEFT AT ZENZELE SHOPPING CENTRE ENTER ROAD BETWEEN SECTION 5 MADADENI HOSPITAL, PROCEED STRAIGHT TURN RIGHT ENTER ROAD SECTION 5 AND OPEN VELD, VIA CRIPPLE CENTRE, VIA CIRCUIT OFFICE, VIA AMAJUBA TECHNOLOGY CENTRE PROCEED STRAIGHT TURN LEFT, VIA AMAJUBA COLLEGE, VIA MAGISTRATES OFFICE, VIA MADADENI POLICE STATION PROCEED STRAIGHT ACROSS ROBOT, TURN RIGHT ON P483 ROAD, TO NEWCASTLE, VIA MATUKUSA NEW SETTLEMENT, TURN RIGHT KEYWAY ROBOT ENTER ASIPHEPHE ROAD PROCEED STRAIGHT ENTER ALBERT WESSELS DRIVE, VIA EMABHODINI PROCEED STRAIGHT VIA ENGINE GARAGE, PROCEED STRAIGHT ACROSS 4 WAY STOP TURN RIGHT AT ROBOT INTO FARADAY STREET, VIA KADBRO VEHICLE TESTING ENTER HARDWICK STREET, TURN OR PROCEED STRAIGHT, VIA VLAM CRESCENT TURN RIGHT AT HARDWICK STREET PROCEED STRAIGHT, TURN LEFT KINGS HOTEL ENTER HARDING STREET PROCEED STRAIGHT, TURN LEFT. ALLEN STREET PROCEED STRAIGHT, TURN LEFT AT KIRKLAND STREET, TURN RIGHT AT VOORTREKKER STREET PROCEED STRAIGHT TERMINUS ENTER APPROVED NEWCASTLE TAXI RANK. RETURN SAME ROUTE TO P1 SECTION7.



LGKZNG13-2017-JUL REGION: ALL

12.25 FROM APPROVED TAXI RANK IN NEWCASTLE PROCEED STRAIGHT ACROSS TERMINUS STREET INTO VOORTREKKER STREET, TURN LEFT AT KIRKLAND STREET, TURN RIGHT AT ALLEN STREET PROCEED STRAIGHT, VIA ARBOR PARK SUBURB. TURN LEFT ENTER N11 ROAD, TURN RIGHT INTO P483 ROAD VIA OSIZWENI TO UTRECHT, TURN RIGHT AT UTRECHT ROAD INTERSECTION ENTER ROAD R34 ROAD. PROCEED STRAIGHT AT BLOOD RIVER PROCEED STRAIGHT ACROSS R33 ROAD ENTER P54 ROAD TO NQUTHU, TURN LEFT AT KWAGRACE SHOPPING CENTRE PROCEED STRAIGHT ON THAT ROAD ENTER MONDLO. TURN LEFT TO MONDLO TAXI RANK. RETURN SAME ROUTE TO NEWCASTLE. 12.26 FROM APPROVES TAXI RANK IN NEWCASTLE PROCEED STRAIGHT ACROSS TERMINUS STREET INTO VOORTREKKER STREET, TURN LEFT AT KIRKLAND STREET, TURN RIGHT AT ALLEN STREET PROCEED STRAIGHT, VIA ARBOR PARK SUBURB, TURN LEFT ENTER N11 ROAD THEN TURN RIGHT INTO P483 ROAD VIA OSIZWENI ROAD TO UTRECHT, TURN RIGHT AT UTRECHT ROAD INTERSECTION ENTER R34 ROAD. PROCEED STRAIGHT AT BLOOD RIVER CROSSROAD PROCEED ACROSS R33 ROAD ENTER P54 ROAD TO NQUTHU APPROVED TAXI RANK DESTINATION, RETURN SAME ROUTE TO NEWCASTLE. 12.27 FROM NEWCASTLE TAXI RANK, PROCEED STRAIGHT ACROSS TERMINUS STREET INTO VOORTREKKER STREET PROCEED STRAIGHT, TURN LEFT AT KIRKLAND STREET, TURN RIGHT AT ALLEN STREET PROCEED STRAIGHT VIA ARBOR PARK SUBURB, TURN LEFT ENTER N11 ROAD PROCEED STRAIGHT, TURN RIGHT INTO P483 VIA OSIZWENI TO UTRECHT, TURN RIGHT AT UTRECHT ROAD INTERSECTION ENTER R34 ROAD PROCEED STRAIGHT, TURN LEFT AT BLOOD RIVER ENTER R33 ROAD AND R34 PROCEED STRAIGHT TO VRYHEID, TURN LEFT AT STILWATER BP GARAGE PROCEED STRAIGHT ENTER R33 ROAD TO PAULPIETERSBURG TURN RIGHT AT KRUGER STREET PROCEED STRAIGHT ENTER PAULPIETERSBURG TAXI RANK. RETURN SAME ROUTE TO NEWCASTLE. 12.28 FROM NEWCASTLE TAXI RANK, PROCEED STRAIGHT ACROSS TERMINUS STREET INTO VOORTREKKER STREET PROCEED STRAIGHT, TURN LEFT AT KIRKLAND STREET, TURN RIGHT AT ALLEN STREET PROCEED STRAIGHT VIA ARBOR PARK SUBURB, TURN LEFT ENTER N11 ROAD PROCEED STRAIGHT, TURN RIGHT INTO P483 VIA OSIZWENI TO UTRECHT, TURN RIGHT AT UTRECHT ROAD INTERSECTION ENTER R34 ROAD PROCEED STRAIGHT, TURN LEFT AT BLOOD RIVER ENTER R33 ROAD AND R34 PROCEED STRAIGHT TO VRYHEID, TURN LEFT AT STILWATER BP GARAGE PROCEED STRAIGHT ENTER R33 ROAD TO PAULPIETERSBURG TURN RIGHT AT KRUGER STREET PROCEED STRAIGHT ENTER PAULPIETERSBURG TAXI RANK. RETURN SAME ROUTE TO NEWCASTLE. 12.29 FROM NEWCASTLE TAXI RANK PROCEED STRAIGHT ACROSS TERMINUS STREET TURN LEFT AT KIRKLAND STREET TURN RIGHT AT ALLEN STREET (MAIN STREET) PROCEED STRAIGHT TO ARBOR PARK SUBURB TURN LEFT ENTER N11 ROAD, PROCEED STRAIGHT TURN RIGHT INTO R483 TO OSIZWENI, UTRECHT TURN RIGHT AT UTRECHT ROAD INTERSECTION ENTER R34 ROAD PROCEED STRAIGHT TURN LEFT AT BLOODRIVER ROAD INTERSECTION ENTER R33 AND R34 PROCEED STRAIGHT TO STILWATER BP GARAGE TURN RIGHT AT CROSS ROAD BEFORE REACHING VRYHEID PROCEED ON R34 TO BHEKZULU TOWNSHIP ENTER R69 ROAD TO LOUWSBURG TURN LEFT AT ROAD INTERSECTION ENTER R66 ROAD TO MAGUDU, TURN LEFT ENTER N2 ROAD PROCEED STRAIGHT ENTER PONGOLA TAXI RANK RETURN SAME ROUTE TO NEWCASTLE. 12.30 FROM NEWCASTLE TAXI RANK ENTER TERMINUS STREET, TURN LEFT AT VOORTREKKER STREET TURN LEFT KIRKLAND STREET, TURN RIGHT INTO ALLEN STREET PROCEED STRAIGHT TO ARBOR PARK SUBURB, TURN RIGHT INTO N11 ROAD PROCEED STRAIGHT TO BALLENGICH TURN LEFT INTO R621 ROAD TO SKOBARIN SETTLEMENT PROCEED STRAIGHT TURN RIGHT ENTER DANNHAUSER TOWN TURN LEFT TO DANNHAUSER APPROVED TAXI RANK, RETURN WITH SAME ROUTE TO NEWCASTLE.



LGKZNG13-2017-JUL

**REGION: ALL** 

12.31 FROM KWAHOFINA ECANAN SECTION NEW SETTLEMENT HOUSING AND THE RIVERSIDE PROCEED STRAIGHT ON ROAD BETWEEN SECTION 3 AND RIVERSIDE HOUSING AT FOUR WAY STOP PROCEED STRAIGHT VIA METHODIST CHURCH VIA SECTION 1 CLINIC AND TAXI RANK, TURN RIGHT AT SECTION 1 RANK PROCEED STRAIGHT, TURN LEFT AT KWAMAVUSO CORNER HOUSE PROCEED STRAIGHT, TURN LEFT AT LUTHERAN CHURCH PROCEED STRAIGHT, TURN RIGHT EMBONGOLWENI CHURCH, VIA BP GARAGE, VIA AMAJUBA DISTRICT OFFICE IKHWEZI SECTION AND VIA SAPS STATION MADADENI AT ROBOT, TURN RIGHT TO INGAGANE INTERSECTION, TURN RIGHT AT THE ROBOT CROSSING INGAGANE RIVER VIA RAILWAY STATION MATUKUSA NEW TOWNSHIP AT KEYWAY MOTORS (MATUKUSA) ROBOT PROCEED STRAIGHT VIA RAILWAY STATION KARBOCHEM, TURN LEFT ENTER ROAD N11 AND TURN RIGHT INTO ALLEN STREET TO NEWCASTLE, VIA ARBOR PARK TOWN HOUSES,

PROCEED ON ALLEN STREET ENTER NEWCASTLE, TURN LEFT AT KIRKLAND STREET, TURN RIGHT AT VOORTREKKER STREET PROCEED STRAIGHT ACROSS TERMINUS STREET TAXI RANK. RETURN WITH THE SAME ROUTE TO MADADENI TOWNSHIP.

IL SAME ROUTE TO MADADENT TOWNSHIP.

OR

TURN RIGHT AT KEYWAY MOTORS ROBOT INTO ALBERT WESSELS ROAD VIA EMABHODINI NEWCASTLE TEXTILE INDUSTRIES AND HEAVY ENGINEERING INDUSTRY. PROCEED STRAIGHT VIA ENGINE GARAGE. VIA FOUR WAY STOP PROCEED STRAIGHT, TURN RIGHT AT ROBOT VIA KARDBRO TESTING STATION, TURN RIGHT ENTER HARDWICK STREET, TURN LEFT AT KINGS HOTEL INTO HARDING STREET PROCEED STRAIGHT, TURN RIGHT AT BP GARAGE AND BRAD LOWS FURNISHERS, INTO ALLEN STREET PROCEED STRAIGHT, TURN LEFT AT KIRKLAND STREET, TURN RIGHT INTO VOORTREKKER STREET PROCEED STRAIGHT ACROSS TERMINUS STREET ENTER NEWCASTLE APPROVED TAXI RANK. RETURN WITH SAME ROUTE TO MADADENI TOWNSHIP.



LGKZNG13-2017-JUL REGION: ALL

1) Application Number: APP0090102

3) Applicant: MS MHLAMBI ID NO. 5507315494087

Association: OSIZWENI TAXI ASSOCIATION

2) Gazette Number: LGKZNG13-2017-JUL

4) Applicant Address: P O BOX 50130 OSIZWENI KWAZULU- NATAL

2952

5) Existing Licence Holder: NOT APPLICABLE

**ID NO.** NOT APPLICABLE

6) Existing Licence Holder Address:

NOT APPLICABLE

7) Type of application: NEW OPERATING LICENCE

8) Operating Licence Number: NOTAVAILABLE

9) Vehicle Type: MINIBUS

**10)** 1 X 19 (SEATED) + 0 (STANDING)

11) Region: AMAJUBA

12.1 FROM SECTION C OSIZWENI (BOB?S SHOPPING COMPLEX).ROUTES"(A) TURN LEFT TO KHUZANI SHOPPING COMPLEX ON THE INTERSECTION TURN LEFT TO MSOMI, PROCEED AND TURN RIGHT TO MAKHANYA ROAD, PROCEED TILL INTERSECTION AND TURN RIGHT TO FIVE STAR SHOPPING CENTRE, TURN LEFT TO XOLANI HIGH SCHOOL ROAD, PROCEED TILL INTERSECTION AND TURN RIGHT TO EMPOMPINI CENTRE THEN TURN LEFT TO (R34) NEWCASTLE ROAD.""(B) TURN RIGHT TO LONG HOMES AREA, PROCEED AND TURN LEFT TO TOP RANK, PROCEED UNTIL VALLEY CAFÉ INTERSECTION AND TURN RIGHT TO POLICE STATION ROAD AND ON THE INTERSECTION TURN LEFT TO WARD SIX, ZAMAZAMA, PROCEED TILL MAKHASANA INTERSECTION AND TURN RIGHT, PROCEED AND TURN LEFT TO EMPOMPINI, TURN LEFT TO (R34) NEWCASTLE ROAD.(C) PROCEED TO OSIZWENI HIGH SCHOOL TURN LEFT AND TURN RIGHT TO TOP RANK, PROCEED TILL VALLEY CAFÉ INTERSECTION, PROCEED TILL EGAGASINI GENERAL DEALER, PHUMLA MQASHI GENERAL DEALER, MAKHASANA GENERAL DEALER, PROCEED AND TURN LEFT TO EMPOMPINI AREA AND TURN LEFT TO (R34) NEWCASTLE ROAD. "TO NEWCASTLE."A) PROCEED FROM MATHUKUSA INTERSECTION WITH (R34) NEWCASTLE ROAD TILL N11 (NATIONAL ROAD) TURN TO LEFT TO N11 THEN TURN RIGHT TO LADÝSMITH ROAD, ALLEN STREET AND TURN LEFT TO KIRKLAND STREET TURN RIGHT TO VOORTREKKER ROAD AND TO NEWCASTLE TERMINUS AND RETURN.""B) PROCEED FROM MATHUKUSA INTERSECTION WITH (R34) NEWCASTLE ROAD TILL INTERSECTION TURN RIGHT TO N11 (NATIONAL ROAD) AND PROCEED TILL THE LEFT OFF-RAMP TO ALBERT WESSEL DRIVE AND PROCEED TO THE THIRD INTERSECTION AND TURN RIGHT TO LADYSMITH ROAD, ALLEN STREET AND TURN LEFT TO EITHER MURCHISON OR KIRKLAND STREET, TURN RIGHT TO VOORTREKKER ROAD TO NEWCASTLE TERMINUS AND RETURN ALONG THE REVERSE ROUTE TO OSIZWENI.

12.2 (A)OSIZWENI TO KWA MADAKANE TERMINUS.

FROM TOP RANK MOVE BETWEEN OSIZWENI AND LEKKERWATER AREA TILL YOU CROSS NTENDEKA RIVER PROCEED TO MOVE BETWEEN MAFAHLAWANE AND KWA MHLABA AREA AND PROCEED TILL SKAAN AREA VIA RAMLAAN STORE TILL YOU CROSS MBABANE RIVER AND PROCEED TO MOVE BETWEEN SPOOKMILL AND SPRINGBOKLAAGTE PROCEED TILL BLACKBANL SCHOOL AREA, FAIRBREEZE EMFUNDWENI AREA PROCEED TILL ANNIEVALE AREA TILL KWA? MADAKANE TERMINUS AND RETURN TO OSIZWENI.



REGION: ALL

## 12.3 OSIZWENI TO MADADENI.

FROM SECTION C OSIZWENI (BOB?S SHOPPING COMPLEX) TURN LEFT TO KHUZANI SHOPPING COMPLEX ON THE INTERSECTIONB TURN LEFT TO MSOMI PROCEED AND TURN RIGHT TO KWA? MAKHANYA ROAD PROCEED AND TURN RIGHT TO FIVES STAR SHOPPING CENTRE TURN LEFT XOLANI HIGH SCHOOL, PROCEED TILL INTERSECTIO AND TURN RIGHT TO EMPOMPINI CENTRE THEN TURN LEFT TO R34 ROAD TO NEWCASTLE PROCEED STRAIGHT TO SEVENTIEN, THEKU NINE MILES AND PROCEED TILL ON THE INTERSECTION TURN RIGHT TO MADADENI INDUSTERIAL AREA ROAD PROCEED TILL INDUSTRIAL AREA SECTION AND PROCEED BETWEEN SECTION 6 AND INDUSTRIAL AREA PROCEED TILL SECTION 6 AND SECTION 7 INTERSECTION AND TURN LEFT TO SECTION 6 BOUNDARY ROAD BETWEEN SECTION 6 AND SECTION 7 PROCEED VIA MADODA SHOPPING COMPLEX AND TURN LEFT TO AMAZULU HIGH SCHOOL ROAD AND ON THE INTERSECTION TURN RIGHT AND PROCEED TILL MADADENI HOSPITAL AND ZENZELE SHOPPING COMPLEX ON THE INTERSECTION TURN RIGHT AND PROCEED TILL INTERSECTION TURN LEFT TO MADADENI SHOPPING CHECKERS AREA AND PROCEED TILL CLINIC INTERSECTION AND TURN LEFT BETWEEN SECTION 2 AND 3 ROAD TILL INTERSECTION AND TURN LEFT TO MAGISTRATE ROAD AND PROCEED TILL MAGISTRATE AREA AND RETURN TO OSIZWENI(B). ON MADADENI 19NDUSTRIAL AREA INTERSECTION TURN LEFT TO MADADENI BOUNDARY ROAD AND PROCEED TILL MADADENI HOSPITAL INTERSECTION AND TURN RIGHT TO MADADENI HOSPITAL AND PROCEED TILL ZENZELE COMPLEX INTERSECTION AND PROCEED TILL INTERSECTION AND TURN LEFT TO CHECKERS ROAD AND PROCEED TILL CLINIC INTERSECTION AND TURN LEFT BETWEEN SECTION 2 AND 3 ROAD TILL INTERSECTION AND TURN LEFT TO MAGISTRATE AREA AND RETURN TO OSIZWENI.(C). AT THEKU INTERSECTION TURN RIGHT TO BLAAWBOSCH AREA AND PROEED BETWEEN BLAAWBOSCH AND SECTION 7 ROAD ON THE INTERSECTION TURN LEFT TO SECTION 7 ROAD PROCEED TILL SECTION 6 AND SEVEN INTERSECTION ON AND TURN RIGHT TO BOUNDARY ROAD PROCEED VIA MADODA SHOPPING COMPLEX AND TURN LEFT TO AMA-ZULU HIGH SCHOOL ROAD AND ON INTERSECTION TURN RIGHT TILL INTERSECTION TURN RIGHT AND PROCEED AND TURN LEFT TO CHECKERS ROAD AND PROCEED TILL CLINIC INTERSECTION AND TURN LEFT BETWEEN SECTION 2 AND 3 ROAD PROCEED TILL INTERSECTION AND TURN LEFT TO MAGISTRATE ROAD PROCEED TILL MAGISTRATE AREA AND RETURN TO OSIZWENI.

## 12.4 OSIZWENI TO KWA MHLABA.

FROM OSIZWENI SHOPPING COMPLEX (SCORE AND SHOPRITE STORE) TURN LEFT TO POLICE STATION AND PROCEED TILL VALLEY CAFÉ INTERSECTION AND TUN TO TOP RANK AND PROCEED AND TURN RIGHT AND MOVE BETWEEN LONGHOMES TO OSIZWENI HIGH SCHOOL PROCEED BETWEEN SECTION E AND D PROCEED VIA CJB SHOPPING COMPLEX PROCEED AND TURN RIGHT TO FULATHELA AREA PROCEED VIA INVERNESS PRIMARY SCHOOL, PROCEED BETWEEN FULATHELA VIA KWA? MHLABA ROAD AND PROCEED TILL KWA? MHLABA AREA AND RETURN TO OSIZWENI.

## 12.5 NEWCASTLE SUBURBS (EMAKHISINI) ROUTES

CONDITIONS: PASSENGERS ARE LOADED AND OFF-LOADED ANYWHERE AT THEIR REQUEST.

STARTING POINT

**NEWCASTLE TERMINUS** 

FROM TERMINUS TURN LEFT TO VOORTREKKER ROAD AND TURN LEFT TO ALLEN STREET, PROCEED UNTIL DRAKENSBERG ROAD INTERSECTION AND TURN RIGHT TO DRAKENSBERG ROAD, PROCEED AND TURN LEFT TO TUGELA DRIVE AND TURN RIGHT TO VON ECK STREET, TURN LEFT TO AQUA-MARINE STREET AND TURN RIGHT TO AMETHYS STREET TURN RIGHT TO DRAKENSBERG ROAD, ON THE INTERSECTION TURN TO VICTORIA ROAD, PROCEED TILL HARDWICK STREET INTERSECTION AND TURN RIGHT TO MURCHISON ON THE SECOND INTERSECTION TURN RIGHT TO VOORTREKKER STREET, PROCEED TILL NEWCASTLE TERMINUS



REGION: ALL

12.6 FROM TERMINUS TURN LEFT TO VOORTREKKER STREET AND TURN LEFT TO KIRKLAND STREET AND TURN LEFT TO ALLEN STREET. PROCEED TILL OFF-RAMP AND TURN LEFT TO N11 (NATIONAL ROAD) TO VOLKSRUST (NO PICKING UP OR DROPPING OFF IN VOLKRUST). FROM N11 PROCEED TILL LANGSNEK STREET, VOLKSRUST. PROCEED TILL JOUBERT STREET AND TURN LEFT TO DAN PIENAAR STREET AND TURN RIGHT TO R23 TO STANDERTON (NO PICKING UP OR DROPPING OFF IN STANDERTON). PROCEED TILL BOTHA STREET, STANDERTON. PROCEED TILL HANDEL STREET AND PROCEED TILL LOMBARD STREET AND TURN LEFT TO R23 TO HEIDELBERG (NO PICKING UP OR DROPPING OFF IN HEIDELBERG), R42 PAST NIGEL, R51 TO SPRINGS, PROCEED AND TURN LEFT TO N17 AND TURN LEFT TO R29 TO SPRINGS AND TURN LEFT TO ERMELO ROAD. PROCEED TILL SECOND AVENUE TURN RIGHT TO SPRINGS TAXI RANK (DROP OFF ON FORWARD JOURNEY ONLY). FROM THERE TURN RIGHT TO FIRST STREET AND TURN RIGHT TO SECOND STREET AND TURN LEFT TO FOURTH AVENUE AND PROCEED TILL R29. PROCEED TILL R51 TO BENONI AND TURN RIGHT TO PAUL KRUGER AND TURN LEFT TO MAIN REEF ROAD AND TURN LEFT TO WILSTEARD AVENUE AND TURN LEFT TO HARPUR EVE STREET AND TURN RIGHT TO BENONI STATION TAXI RANK. FROM BENONI STATION TAXI RANK TURN TO LUTON ROAD AND TURN RIGHT TO LIVERPOOL ROAD AND TURN LEFT TO LANCASTER ROAD, TURN RIGHT TO BIRMINGHAM ROAD TURN RIGHT TO LINCOLN STREET TURN LEFT TO COMMISSIONER STREET AND TURN LEFT TO VAN DYK ROAD. TURN RIGHT TO BARRY MARAIS ROAD AND TURN RIGHT TO R23 TO HEIDELBERG, RETURN VIA SAME ROADS AS FORWARD JOURNEY VIA HEIDELBERG, STANDERTON, VOLKSRUST.

## 12.7 NEWCASTLE TO VRYHEID

FROM SIZWE TAXI RANK IN NEWCASTLE JOIN VOORTREKKER STREET LEFT INTO MURCHISON STREET RIGHT INTO ALLEN STREET CONTINUE ALONG LADYSMITH ROAD, LEFT INTO R23 RIGHT INTO UTRECHT ROAD RIGHT INTO R34 LEFT AT BLOOD RIVER TO R34 INTO VRYHEID CONTINUE ALONG KERK STREET TO THE STATION TAXI RANK IN VRYHEID AND RETURN OVER THE SAME ROUTE. TIME TABLE: AS AND WHEN REQUIRED

TARIFF: AS PER AGREEMENT

RESTRICTION : BETWEEN NEWCASTLE AND VRYHEID NO PERSONS WILL BE PICKED UP AND ALSO BETWEEN VRYHEID AND NEWCASTLE.



LGKZNG13-2017-JUL REGION: ALL

1) Application Number: APP0090107

3) Applicant: ZA MATHONSI ID NO. 6810235543085

Association: CALUZA TAXI ASSOCIATION

2) Gazette Number: LGKZNG13-2017-JUL

4) Applicant Address:
9 ANNE STOFFORD DRIVE
MONTROSE
PIETERMATZBURG

KWA-ZULU NATAL 3201

5) Existing Licence Holder: NOT APPLICABLE

**ID NO.** NOT APPLICABLE

6) Existing Licence Holder Address:

NOT APPLICABLE

7) Type of application: NEW OPERATING LICENCE

9) Vehicle Type: MINIBUS TAXI

8) Operating Licence Number:

LGKZN0403001197

**10)** 1 X 9-16 (SEATED) + 0 (STANDING)

11) Region: UMGUNGUNDLOVU

## 12.1 HAREWOOD / DAMBULA

INBOUND" ORIGIN: HAREWOOD TERMINUS (KPE0050) TO PROFESSOR NYEMBEZI (SYMONS CENTRE) TAXI TERMINAL (KPC0093)

FROM: C19, C9, CALUZA, MR7, MOSES MABHIDA (EDENDALE), LANGALIBALELE (LONGMARKET STREET), BOSHOFF STREET.

OUTBOUND ORIGIN: PROFESSOR NYEMBEZI (SYMONS CENTRE) TAXI TERMINAL (KPC0093) TO HAREWOOD TERMINUS (KPE050).

FROM: PIETERMARITZ STREET, PINE STREET, EDENDALE, MR7, CALUZA, C9, C19.

## ALTERNATIVE ROUTINGS

INBOUND: C19, C9, CALUZA, MR7, MOSES MABHIDA (EDENDALE), LANGALIBALELE (LONGMARKET STREET), RETIEF STREET, CHURCH STREET.

FROM: C19, C9, CALUZA, MR7, MOSES MABHIDA (EDENDALE), LANGALIBALELE (LONGMARKET STREET), RETIEF STREET, PIETERMARITZ STREET, BOURKE STREET, CHURCH STREET.

FROM: C19, C9, CALUZA, MR7, MOSES MABHIDA (EDENDALE), LANGALIBALELE (LONGMARKET STREET), RETIEF STREET, PIETERMARITZ STREET, SYMONS, CHURCH STREET, BOSHOFF STREET.

## OUTBOUND

FROM: PIETERMARITZ STREET, WEST STREET BUS / TAXI STATION, WEST STREET, JABU NDLOVU STREET, MOSES MABHIDA (EDENDALE), MR7, CALUZA, C9, C19.

FROM: PIETERMARITZ STREET, WEST STREET BUS / TAXI STATION, WEST STREET, BURGER STREET, MOSES MABHIDA (EDENDALE), MR7, CALUZA, C9, C19.

FROM: PIETERMARITZ STREET, WEST STREET BUS / TAXI STATION, WEST STREET, PRINCE ALFRED STREET, CAMPSDRIFT, MOSES MABHIDA (EDENDALE), MR7, CALUZA, C9, C19.



## 12.2 CALUZA / KWA-RISHO

INBOUND ORIGIN: CALUZA RESERVOIR TERMINUS (KPE0043) TO PROFESSOR NYEMBEZI (SYMONS CENTRE) TAXI TERMINAL (KPC0093).

FROM: C1, CALUZA, MR7, MOSES MABHIDA (EDENDALE), LANGALIBALELE (LONGMARKET STREET), BOSHOFF STREET.

OUTBOUND"ORIGIN: PROFESSOR NYEMBEZI (SYMONS CENTRE) TAXI TERMINAL (KPC0093) TO CALUZA RESERVOIR TERMINUS (KPE0043).

FROM: PIETERMARITZ STREET, PINE STREET, MOSES MABHIDA (EDENDALE), MR7, CALUZA, C1.

## ALTERNATIVE ROUTINGS

INBOUND FROM: C1, CALUZA, MR7, MOSES MABHIDA (EDENDALE), LANGALIBALELE (LONGMARKET STREET), RETIEF STREET, CHURCH STREET.

FROM: C1, CALUZA, MR7, MOSES MABHIDA (EDENDALE), LANGALIBALELE (LONGMARKET STREET), RETIEF STREET, PIETERMARITZ STREET, BOURKE STREET, CHURCH STREET.

FROM: C1, CALUZA, MR7, MOSES MABHIDA (EDENDALE), LANGALIBALELE (LONGMARKET STREET), RETIEF STREET, PIETERMARITZ STREET, SYMONS, CHURCH STREET, BOSHOFF STREET

## OUTBOUND

FROM: PIETERMARITZ STREET, WEST STREET BUS / TAXI STATION, WEST STREET, JABU NDLOVU STREET, MOSES MABHIDA (EDENDALE), MR7, CALUZA, C1.

FROM: PIETERMARITZ STREET, WEST STREET BUS / TAXI STATION, WEST STREET, BURGER STREET, MOSES MABHIDA (EDENDALE), MR7, CALUZA, C1.

FROM: PIETERMARITZ STREET, WEST STREET BUS / TAXI STATION, WEST STREET, PRINCE ALFRED STREET, CAMPSDRIFT, MOSES MABHIDA (EDENDALE), MR7, CALUZA, C1.

## 12.3 2. MBANJWA.

## INBOUND

ORIGIN: MBANJWA TERMINUS (KPE0045) PROFESSOR NYEMBEZI (SYMONS CENTRE) TAXI TERMINAL (KPC0093)

ROUTE: MBANJWA, CALUZA, MR7, MOSES MABHIDA (EDENDALE), LANGALIBALELE (LONGMARKET STREET), BOSHOFF STREET.

## OUTBOUND

ORIGIN: PROFESSOR NYEMBEZI (SYMONS CENTRE) TAXI TERMINAL (KPC0093) MBANJWA TERMINUS (KPE0045).

ROUTE: PIETERMARITZ STREET, PINE STREET, EDENDALE, MR7, CALUZA, MBANJWA.

## ALTERNATIVE ROUTINGS.

INBOUND: MBANJWA, CALUZA, MR7, MOSES MABHIDA (EDENDALE), LANGALIBALELE (LONGMARKET STREET), RETIEF STREET, CHURCH STREET.

MBANJWA, CALUZA, MR7, MOSES MABHIDA (EDENDALE), LANGILABELELE (LONGMARKET STREET), RETIEF STREET, PIETERMARITZ STREET, BOURKE STREET, CHURCH STREET.

MBANJWA, CALUZA, MR7, MOSES MABHIDA (EDENDALE), LANGALIBALELE (LONGMARKET STREET), RETIEF STREET, PIETERMARITZ STREET, SYMONS, CHURCH STREET, BOSHOFF STREET.

OUTBOUND: PIETERMARITZ STREET, WEST STREET BUS / TAXI STATION, WEST STREET, JABU NDLOVU STREET, MOSES MABHIDA (EDENDALE), MR7, CALUZA, MBANJWA.

PIETERMARITZ STREET, WEST STREET BUS / TAXI STATION, WEST STREET, BURGER STREET, MOSES MABHIDA (EDENDALE), MR7, CALUZA, MBANJWA.

PIETERMÀRITZ STREÉT, WEST STREÉT BUS / TAXI STATION, WEST STREET, PRINCE ALFRED STREET, CAMPSDRIFT, MOSES MABHIDA (EDENDALE), MR7, CALUZA, MBANJWA.



REGION: ALL

1) Application Number: APP0090108

3) Applicant: C MHLONGO ID NO. 6005056114088

Association: UMLAZI NORTH TAXI OWNERS

**ASSOCIATION** 

5) Existing Licence Holder: NOT APPLICABLE

**ID NO. NOT APPLICABLE** 

2) Gazette Number: LGKZNG13-2017-JUL

4) Applicant Address:
B 1519 UMLAZI TOWNSHIP
DURBAN
KWAZULU NATAL
4031

6) Existing Licence Holder Address:

NOT APPLICABLE

7) Type of application: NEW OPERATING LICENCE

9) Vehicle Type: MINIBUS TAXI

11) Region: NINGIZMU 2

8) Operating Licence Number: LKNKZN017429

**10)** 1 X 9-16 (SEATED) + 0 (STANDING)

## **12.1** Route 1

From approved Taxi Rank Umlazi Station North side into Sokesimbone Road left into King Dingane Borabora turn around to King Dingane, left into Sibusiso Mdakane Road R1902 PICK N' DROP left into Mangosuthu High Way PICK 'N DROP left into Prince Mshiyeni Memorial Hospital, back to Mangosuthu Highway, left into R102, right into M4, left into Moore Road right into Warwick Avenue, turn right to West Street drop passengers along West Street into Point Road right into Fisher Street, right into Shepstone Street, left into Pine Street, right into Field Street, left into Queen Street Taxi Rank and proceed to Queen Street Rank OR

"Queen Street, right into Russell Street, left into Leopold Street, left into Market Road, into the Service road behind the English Market, and proceed to the Taxi Rank"

and return as follows:

1.1. From Queen Street Taxi Rank, right into Russell Street, left into Leopold Street, left into Market Road, into Williams Road, left into Moore Road, into Inkosi Albert Luthuli Freeway (M4), and proceed to Umlazi along the forward route in reverse

1.2. From Warwick Avenue Taxi Rank, left into West Street, right into Williams Road, left into Moore Road, into Inkosi Albert Luthuli Freeway (M4), and proceed to Umlazi along the forward route in reverse

NB:NO PICKING UP OF PASSENGERS IN THE CBD ON THE INWARD JOURNEY AND NO DROPPING OFF ON THE OUTWARD JOURNEY

## **12.2** Route 2

From Approved Taxi Rank Umlazi Station North side Sokesimbone Road, left into King Dingane, Borabora turn to King Dingane into Sibusiso Mdakane Road becoming Road R1902, PICK 'N DROP, joining South Coast Road, Edwin Swales VC Drive, M7 right into Sarnia Road pass Rossburgh, right turn Umbilo Road right turn Gale Street turn right into Dalton Road to Approved Taxi Stop in Dalton Road and return from Dalton Road, turn right into Williams Road, into Sydney Road, into Sarnia, Umbilo Road, into Edwin Swales VC Drive (M7), right into South Coast Road, into Mangosuthu Highway (M30), RIGHT INTO rOAD 1902 into Sibusiso Mdakane and proceed as per forward route in reverse to Umlazi Taxi Rank at Umlazi Station North Side

## **12.3** Route 3

From Approved Taxi Rank Umlazi Station North Side along Sokesimbone Road, turn left into King Dingane left into Sibusiso Mdakane Road becoming Road R1902, PICK N'DROP, turn left into Prince Mcwayizeni and turn left into Isipingo Old Main Road left to approved Taxi Rank at Alexandra Road, left into Church Lane, turn right into Nwabi Road back to Isipingo Old Main Road and proceed to Umlazi Taxi Rank along the same route in reverse

## **12.4** Route 4

From Approved Taxi Rank Umlazi Station North Side Sokesimbone Road turn left King Dingane, Borabora Road turn around back into King Dingane left into Sibusiso Mdakane Road becoming Road R1902 PICK 'N DROP, turn left into Prince Mcwahyenzi and turn left into Isipingo Old Main Road, turn right into Rana Road, turn right into R102 turn left into Prospection Industrial Area, PICK - UP AND SET DOWN and return to Umlazi North Taxi Rank along the same route in reverse

# **12.5** Route 5

From Approved Taxi Rank Umlazi Station North Side Sokesimbone turn left King Dingane Borabora turn around back to King Dingane left Sibusiso Mdakane Road becoming Road R1902 PICK 'N DROP turn left Mangosuthu Highway PICK 'N DROP Prince Mshiyeni Memorial Hospital turn left to R102 Umbilo Road, Berea Road and proceed into and along the Western Freeway (N3) turn left into M13 and turn left into Richmond Road, turn right into Alexandra Road, Clark Road right into Moss Road right into Alexandra Road to Approved Taxi Stop in Swanfield Road, Westmed, and return along the same route to Umlazi North Taxi Rank in reverse



## 12.6 Route 7 CONDITIONS

- 1. ALL PASSENGERS WILL BE PICKED UP AND DROPPED OFF IN AREAS DESIGNATED BY THE MUNICIPALITY FOR SUCH PURPOSES
- 2. NO PICK UP OF PASSENGERS WILL BE EFFECTED IN AREAS WHICH DO NOT FALL UNDER THE JURISDICTION OF THE ASSOCIATION SAVE PASSENGERS WHO ARE BEING CONVEYED DIRECTLY TO THE STARTING POINT
- 3. ENTRY OR RANKING ON PRIVATE PROPERTY IS NOT PERMITTED WITHOUT THE WRITTEN PERMISSION OF THE LANDLORD, A COPY OF WHICH MUST BE SUPPLIED TO THE BOARD.
- 4. WITHOUT HAVING ENTERED INTO AN AGREEMENT WITH OTHER OPERATORS ON A COMMON ROUTE AS CONTEMPLATED SECTION 88(2)(B) OF ACT 22 OF 2000, THE PICKING UP OR SETTING DOWN OF PASSENGERS ON SUCH ROUTE IS NOT PERMITTED. A COPY OF SUCH AGREEMENT MUST BE SUPPLIED TO THE BOARD.
- 5. AT RANKS, WHETHER ON STREET OR OFF STREET, ONLY THE TAXIS THAT CAN BE ACCOMMODATED IN THE DEMARCATED AREA MAY OCCUPY THE RANK. EXCESS VEHICLES MUST HOLD ELSEWHERE.
- 6. NO PICKING UP OR SETTING DOWN DOWN OF PASSENGERS PERMITTED ON ROUTE 5 ALONG THE WESTERN FREEWAY (N3) AND THE M13 EITHER WAY



LGKZNG13-2017-JUL

**REGION: ALL** 

1) Application Number: APP0090110

 Applicant: VT NYANDENI ID NO. 5306160443087

Association: MADADENI TAXI OWNERS ASSOCIATION

5) Existing Licence Holder: NOT APPLICABLE

**ID NO.** NOT APPLICABLE

2) Gazette Number: LGKZNG13-2017-JUL

4) Applicant Address: P.O. BOX 135 NQUTHU KWA-ZULU NATAL 2951

Existing Licence Holder Address:

NOT APPLICABLE

7) Type of application: NEW OPERATING LICENCE 8) Operating Licence Number: LKNKZN0127887

9) Vehicle Type: MINIBUS 10) 1 X 13 (SEATED) + 0 (STANDING)

11) Region: AMAJUBA

12.1 ROUTE 1 From KwaHofina Canan Section new settlement housing and the riverside proceed straight on road between Section 3 and Riverside Housing at four way stop proceed straight via Methodist Church via Section 1 Clinic and Taxi Rank,turn right at Section 1 Rank proceed straight turn left at KwaMavuso Corner house proceed straight turnleft at Lutheran Church proceed straight turn right at Embongolweni Church,via BP Garage via Amajuba District Office Ikhwezi Section and via SAPS Station Madadeni at robot turn right to Ingagane intersection,turn right at the robot crossing Ingagane River via Matukusa New Township at Keyway Motors (Mastukusa) robot proceed straight via Railway Station Karbochem,turn left enter Road N11 and turn right into Allen Street to Newcastle,via Arbor Park Town Houses,proceed on Allen Street enter Newcasle,turn left at Kirkland Street,turn right at Voortrekker Street proceed straight across Terminus Street Taxi Rank return with same route to Madadeni Township.

OR

Turn right at Keyway Motors robot into Albert Wesswls Road via Emabhodini(Newcasle Textile Industries and heavy engineering industry), proceed straight Engen Garage via Four way stop proceed straight, turn right at robot via Kardbro Testing Station, turn right enter Hardwick Street, turn left at Kings Hotel into Harding Street proceed straight, turn right at BP Garage and Bradrows Furthers, into Allen Street proceed straight, turn left at Kirklands Street, turn right into Voortrkker Street proceed straight across Terminus Street enter Newcasle approved Taxi Rank return with same route to Madadeni Township.

## **12.2** ROUTE 1

## MADADENI TO NEWCASTLE

From KwaHofina eCanan Section new settlement housing and the riverside proceed straight on road between Section 3 and Riverside Housing at four way stop proceed straight via Methodist Church via Section 1 Clinic and Taxi Rank, turn right at Section 1 rank proceed straight, turn left at KwaMavuso Corner house proceed straight, turn left at Lutheran Church proceed straight, turn right Embongolweni Church, via BP Garage, via Amajuba District Office Ikhwezi Section and via SAPS Station Madadeni at Robot, turn right to Ingagane intersection, turn right at the robot crossing Ingagane River via Railway Station Matukusa New Township at Keyway Motors (Matukusa) robot proceed straight via Railway Station Karbochem, turn left enter Road N11 and turn right into Allen Street to Newcastle, via Arbor Park Town Houses, proceed on Allen Street enter Newcastle, turn left at Kirkland Street, turn right at Voortrekker Street proceed straight across Terminus Street Taxi Rank. Return with the same route to Madadeni Township.

OR

Turn right at Keyway Motors robot into Albert Wessels Road via Emabhodini (Newcastle Textile Industries and heavy engineering industry. Proceed straight via Engine Garage. Via Four way stop proceed straight, turn right at robot via Kardbro Testing Station, turn right enter Hardwick Street, turn left at Kings Hotel into Harding Street proceed straight, turn right at BP Garage and Brad lows Furnishers, into Allen Street proceed straight, turn left at Kirkland Street, turn right into Voortrekker Street proceed straight across Terminus Street enter Newcastle approved Taxi Rank. Return with same route to Madadeni Township.



## 12.3 ROUTE 2

From Madadeni Library and Community Hall, turn left via Beer Wholesale, turn right at robot, and proceed via Amajuba College via Magistrate Office.

OR

From Madadeni Library, turn right to Road intersection between Section 2 and 3, turn left via KwaSbali Tavern (between 2 and 3), turn left Methodist Church, proceed via Section 1 Clinic via Khuzani Shopping Centre, proceed straight via BP garage, via Amajuba District Municipality Office, via Ikhwezi Section/Police Station, Turn right at Robot, turn right to Ingagane Road intersection. Turn right at the robot crossing Ingagane River; via Matukusa New Township at Keyway Motors (Matukusa) robot proceed straight via Railway Station Karbochem. Turn left enter Road N11 and right into Allen Street to Newcastle via Arbor Park Town houses, proceed on Allen Street enter Newcastle. Turn left at Kirkland Street, turn right at Voortrekker Street proceed across Terminus Street enter approved Newcastle Taxi Rank. Return with the same route to Madadeni Township.

## **12.4** ROUTE 3

From Madadeni High School turn right at eMatsheni Amhlophe via eNyokeni Section 3, turn left Vodacom Containers via Bhekukuphiwa Restaurant, left at eHashini Stop via St John Church, turn right towards Shoprite Centre, right at Clinic No.7, via KwaSbali Tavern, turn left at Methodist Church, via Clinic No.1 at Section 1 via Section1, turn left at BP Garage, via Amajuba Municipality Office, via Ikhwezi Section, via Madadeni Police Station, turn right at robot, right at Ingagane intersection Robot, enter Road 0483 from Utrecht, Osizweni to Newcastle, turn right at Keyway Motors to Emabhodi, via Protection Service turn enter right Allen Street at keyway Motors proceed straight, via Railway Station via Karbochem off-ramp turn left enter N11, turn right at Allen Street to Newcastle, proceed on Allen Street, turn left at Kirkland Street, turn right at Voortrekker Street, proceed across Terminus Street enter approved Newcastle Taxi Rank. Return with same route to Madadeni Township.

ALTERNATE: ROUTE 3

Starting point same as above but at Keyway Motors proceed straight, via Railway Station, via Karbochem offramp, turn left enter N11, Turn right at Allen Street to Newcastle, proceed straight via Arbor Park Suburbs proceed along Terminus Street enter Newcastle approved Taxi Rank. Return same route to Madadeni Township.

## **12.5** ROUTE 4

From KwaBester (turn off to Iscor), via Hostel, via Egesini, right at road intersection, right at Zenzele T-junction (between 4 and 5), via Wall to Wall shop, via Surgery, via Ezincwadini, via Mazibuye Testing Station, left of right via Amajuba College, via Magistrates Office, via Police Station, turn right at Ingagane Intersection and robot. At Keyway Moors proceed straight via Railway Station, via Karbochem, turn left or enter N11 Road, turn right at Allen Street, via Arbor Park, Police Station/Newcastle High School, turn left at Kirkland Street, turn right at Voortrekker Street proceed across Terminus Street enter approved Newcastle Taxi Rank. Return with same route to Madadeni Township.

OF

From bester Stop T-disjunction (Iscor PTY LTD), turn off. Turn left at eMatsheni Amhlophe proceed straight via Old KZT Depot, via World of Praise Church, turn right at T-junction, turn left at Robot Beer Wholesale, Enter road between Section 2 East and Section 5 West, turn right proceed on road, via Section 5, Amajuba College, Magistrates Office and Police Station proceed to Ingagane T-Junction, turn right to Ingagane intersection. At Kewway Motors (Matukusa) robot proceed straight via Railway Station Karbochem, turn left enter Road 11 and turn right into Allen Street to Newcastle. Via Arbor Park Town houses, proceed on Allen Street enter Newcastle, turn left at Kirkland Street, turn right at Voortrekker Street proceed across Terminus Street enter approved Newcastle Taxi Rank. Return with same route to Madadeni Township.



REGION: ALL

## 12.6 ROUTE 5

From Zenzele Shopping Centre, turn right at Madadeni Hospital, turn left at Thokoza Shopping Centre, turn right at School for Deaf, turn left Clinic No.5, Section5, via Ntobeko L. P. School, turn left or right Amajuba College, via Magistrate Office, via Police Station, Turn right to Ingagane intersection, turn right at the robot crossing Ingagane River, via Matukusa new Township. At keway Motors (Matukusa) robot turn right at intersection between 5 and 2 towards Beer Wholesale, turn left at robot, proceed. Turn left at Clinic 3 Section 3 via KwaSibali tavern, Turn left at Methodist, via Section I, via Amajuba District Office, via Khuzani Shopping Center, left at BP Garage, via Magistrate via Amajuba District, via Ikhwezi Section, turn right at Madadeni Police Station robot, proceed straight turn right into P483 road to Matukusa new settlement (pick and drop) proceed straight, turn at Keway Motors into Asiphephe Road proceed straight enter Albert Wessels drive to Newcastle Textile Industries offload and load all around Textile Industries or return with same route to Madadeni approved taxi Rank.

Proceed turn left at Clinic 3 Section 3 via KwaSbali Tavern, left at Methodist, via Section 1, via Amajuba District Office, via Khuzani Shopping Center, left at BP Garage via Magistrates Office via Amajuba District via Ikhwezi Section, right at Madadeni Police Station robot, proceed to Newcastle or return with same route to approved Checkers Taxi Rank.

## **12.7** ROUTE 6

From Brewery (Sorgum Beer) Town Miles Tavern (KwaMsimango), turn left at Brewery, via Ithala Industrial site at Section 6, turn right across road Moyomuhle Taxi Rank, Turn right at KwaDlamini Corner House between Hospital and Section 6, proceed straight, turn left Zenzele Shopping Center at Section 5, proceed between Section5 and Madadeni Hospital. Turn right at road intersection Short Homes. Via Cripple Centre via Education (Office Circuit Office) road between Section 5 opening veld, via Amajuba Technology Centre, left enter road from old KZT depot, Beer Wholesaler, via Amajuba College, via Magistrate Office proceed straight to Ingagane River, via Matukusa new Township. At Keway Motors (Matukusa) robot proceed straight via Railway Station, Karbochem, turn left enter road N11 and return right into Allen Street to Newcastle, via Arbor Park Town Houses, proceed on Allen Street enter Newcastle, turn left at Kirkland Street, turn right at Voortrekker Street, proceed across Terminus enter approved Newcastle Taxi Rank. Return with same route to Madadeni Township.

## **12.8** ROUTE 7

From N Section Taxi Rank KwaNyembe, turn right enter P Section enter road from P1 Stop, via Post Box, turn left at Stafford Clinic or right. Turn right enter M Section. Turn right at road intersection via Dedangifunde High School, turn left Muzikayise Junior Primary, turn right enter L Section straight turn left on road between Section 7 and Section 6 to Madadeni Brewery via Virginia Supermarket, via Madadeni Light Industries, via Binda Hardware Moyomuhle Taxi Rank and Community Centre. At robot turn right enter Main Road P483 from Newcastle to Osizweni, Buffalo flats and Utrecht to Newcastle at Ingagane robot cross-over Ingagane River turn left at Keyway Motors robot into Asiphephe Road enter Albert Wessels Road. Via light and textile Industries eMabhodini to Newcastle via Protection Service turn right Allen Street proceed turn left at Kirkland Street, turn right at Voortrekker Street proceed across Terminus Street, enter approved Newcastle Taxi Rank. Return with same route to Madadaeni Township.



**REGION: ALL** 

## **12.9** Route 8

From R-Section Taxi Rank R826 House right, enter road between R-Section and Section 6, turn left Rasta Pazza Shop, straight, via Zenzele Shopping Complex, via Madadeni Hospital, turn right at intersection, via Cripple Centre and via Circuit Office, via Amajuba Technology Centre, turn left enter Section 2, via Amajuba College, via Magistrates Offices and Madadeni Police Service, turn left at Ingagane intersection robot Road 483, via Matukusa new settlement, at Amatukusa robot, turn right into Asiphephe Road, proceed straight enter Albert Wessels Road, via Emabhodini Textile and Light Industies.

ALTERNATIVE ROUTE

From Egesini Section 7 R via Khulakahle Creche, via Mcebowolwazi Primary School, turn right at Mcebowolwazi Primary School, turn left at L Post Office Box, turn left at House L597, turn right at Mazulu High School, turn left at Zenzele Supermarket, via Madadeni Hospital, turn right at road intersection, via Cripple Centre, via Education Circuit Office, via Amajuba Technology, turn left, enter Section 2 road, via Amajuba College, via Magistrates Office and SAPS Station, proceed straight, via Ikhwezi Station, turn right at Asiphephe Road, eneter Albert Wessels Road, via Amabhodini proceed straight, via Protection Services, turn right, enetr Allen Street, proceed straight, turn left at Kirkland Street, turn right at Voortrekker Street, proceed across Terminal Street, enter Newcastle Approved Taxi Rank and return with same route to Madadeni Section

#### **12.10** ROUTE 9

#### LISTER FARM/SIZANANI SCHOOL

Gravel Road, via Sizamokuhle Primary, via Family Pack Store, turn right straight, across the Theku River/Buthelezi Shop 1087, Via Hloniphani Rest on the right, enter P 1 Section (MTN Arial) Buhlebomshado Shop, turn left at Mkhulukhulu Store, turn right at Kusakusa/Something XM Section, via Eyakho Complex go straight via Ekuphakameni Store, turn left at Lokothwayo Brick Blocks, turn right at Ekhamduze Liquor Store L Section, via Madoda Butchery and Café Enterprise, turn right at Madadeni Brewery via Virginia Supermarket, via Madadeni Light Textile Industries, via Binda Building Material Supply Store, straight Moyomuhle Taxi Rank via Community Centre. At robot turn right enter main road from Newcastle to Osizweni Utrecht- straight across Ingagane River robot to the next robot via Keyway Motors, return right to Albert Wessels Drive or straight, via Railway Station Karbochem off-ramp, turn left enter N11 about 1 kilometer drive turn right into Allen Street, via Arbor Park straight into Town (Allen Street) turn left at Kirkland Street, turn right an drive across street enter approved Newcastle Taxi Rank.

## **12.11** ROUTE 10

## JOBSTOWN / EMASONDEZA ROUTE

From Kwadanisa stop Jobgstown, turn right on Road D1335, Via Zuka Trust Farm, turn left Jobstown School and Isikhalisezwe S. Primary School, proceed across Theku River, via Maskraal proceed straight, enter Section Madadeni, turn right at Iscor Hostel, via Iscor Hostel (Ingqayi Hostel) proceed straight turn left at eMatsheni Amhlophe, turn right at corner house KwaMdlalose proceed straight turn left Shoprite Checkers enter Checkers approved Taxi Rank off-load and return with same route to Masondeza.

## ALTERNAIVE ROUTE

From KwaMdlalose corner house proceed straight via Checkers Shopping Center, via Section 3 Clinic, turn right at road intersection proceed straight via KwaSibali turn left at Methodist Church proceed straight via Section 1 Taxi Rank via Ekhuzani, via Embongolweni, via BP Garage, via Ikhwezi Section, via Madadeni Police Station at the robot turn left proceed straight enter Magistrate and Welfare Office parking and load / offload. Return the same route to Madadeni Checkers.



## 12.12 ROUTE 11

SIBHASHA (KILBARCHAN)

From Newcastle Taxi Rank, turn left into Terminus Street, Turn right at Voortrekker Street, turn left at Kirkland Street, and turn right at Allen Street.

OR

ALTERNATIVE

From Newcastle Taxi Rank, turn right at Terminus Street, turn left at Sutherland Street, turn left at Hospital via Provincial Hospital Newcastle Prison turn right into Allen Street, proceed turn right intoN11 Ladysmith Road, turn right to Indian Village return same route across N11, left into Kilbarchen Village, turn left at 4th Avenue return same route turn left into Ingagane Road, turn left to Kilbarchen Golf Club return same route turn left, at Buthelezi Street via Old PowerStation. Proceed straight into Ingagane Township; turn left into Ingagane Club into 3rd Avenue at Ingagane Township Office return with same route to Madadeni.

#### ALTERNATIVE ROUTE

From Newcastle Taxi Rank proceed across Terminus Street, turn left at Voortrekker Street, turn right at Kirkland Street, proceed straight turn left at Sutherland Street via Pick 'N Pay Shopping center via Technikon SA. Turn left at Hospital Street proceed straight turn right Allen Street via Arbor Park Suburb, turn left enter N11 turn right into P483 Road to Madadeni, Osizweni and Utrecht, turn right Karbochem via Karbochem proceed straight via Roy Point Cemetery, proceed straight enter Vezibuhle Settlement (known as Empongpongweni) return with the same route to Newcastle approved Taxi Rank.

#### **ALTERNATIVE TO ROUTE 11**

Turn right to Ballangeigch and return and turn left toVezibuhle

# **12.13** ROUTE 12

## FROM MADADENI TO OSIZWENI TOWNSHIP

From Magistrate Office, Madadeni Township, turn left enter road between Section 2 and Municipality Offices. Turn right at BP Garage; proceed straight via Imbongolweni Church, via Khuzani Shopping Centre via Methodist Church. Sections 1 proceed straight at four way stop on road between riverside houses and Section 3 turn right at KwaMaboya. Via eHashini stop. Via St Hohn Church, turn right at Checkers Shopping Center via Clinic Section 3, turn left at Clinic, and proceed via Madadeni Library, via Beer Wholesale Deport, via Mazibuye Testing Station. Proceed straight, at Zenzele Shopping Center, turn right and turn left via Madadeni Hospital road between Section 6 and Madadeni Hospital, turn left at Amazulu High School, turn right at road intersection (road between Section 6 and section7), via Madoda Shopping Enterprise, turn right at Madadeni Brewery via Moyomuhle Taxi Rank, turn left at the robot enter road to Osizweni and Utrecht via nine mile stop, via Blaaubosch area, turn right at Empangeni, turn left enter Osizweni Township (South), proceed straight via Qhubimfundo S. P. School and via Xolani High School. Turn right at KwaMashu stop. Turn left at Mphazima Restaurant and Hlanganani Shopping Centre, proceed straight, turn right at road intersection via Osizweni Business are, via Post Office (Osizweni) and S.A.P.S. Station, turn left proceed straight to Top Tank, turn left KwaMbhoko (Sand Supply Deport) via Long Homes Housing, turn right at Matsheketsheni Section, via Kwa Bob Shopping Centre, and Maskophasini, turn left at Depot. On the third road from Khuzani Shopping Centre, turn right via KwaMakhanya Shopping Center, turn right at Kwa Vilakazi corner house, via 5 Star Centre and Fire Station Osizweni, turn right at T.V. Liquor Store. Proceed Straight via Kakalaspan Area (rural area) via Millenium Cash Store. Empompini return same route to Madadeni Township.



## **12.14** ROUTE 13

#### IMPONDO/BAHLOKAZI

From Newcastle approved Taxi Rank, turn right at Terminus street, turn left at Gurtherland Street, turn right at Scotts Street, via Pick'n Pay Shopping Centre, proceed straight via Capricorna Hotel, enter Boundary Street at Lenoxton Township, proceed via Caltex Garage (Petrol), via Richview Civic Hall, via Bab's Scrap yard, via Ncandu Combined School, turn left at Chemsford Road, via Farmers Association Auction Sale, turn right to Road D502 to Ekuseni Youth Development Centre, enter Chempsford Road, proceed straight. At Chempsford Dam, turn right into Road R621 to Bahlokazi High School. Return with the same Road R621 from Haigh School via Chemsford Water Works. Return with the same route from Gijima School R621, turn right at Chelmsford Dam. Return with the same route to Newcastle approved Taxi Rank.

## **12.15** ROUTE 14

#### MADADENI TO NEWCASTLE

From P1 Section 7(P) proceed straight to Kwamakhulukhulu Supermarket, turn left at the corner proceed straight, turn right Engulubeni or Kusakusa enter M-Section 7, via Eyakho Shopping Complex proceed straight via Ekhamduze Store, turn left at Lokothwayo Brick & Tile Supply, turn right at EkhamduzeLiquor Store enter L Section proceed, straight turn right, at intersection, enter road between Section 7 (L0 and Section 6, turn left proceed straight, via Amazulu High School, turn left at Eyethu Motors Spares. Proceed straight on road between Madadeni Hospital and Section 6, turn left at Zenzele Shopping Centre enter road between Section 5 Madadeni Hospital, proceed straight turn right enter road Section 5 and open veld, via Cripple Centre, via Circuit Office, via Amajuba Technology Centre proceed straight turn left, via Amajuba College, via Magistrates Office, via Madadeni Police Station proceed straight across robot, turn right on P483 road, to Newcastle, via Matukusa new settlement, turn right Keyway robot enter Asiphephe road proceed straight enter Albert Wessels Drive, via Emabhodini proceed straight via Engine Garage, proceed straight across 4 Way stop turn right at robot into Faraday Street, via Kadbro Vehicle Testing enter Hardwick Street, turn or proceed straight, via Vlam Crescent turn right at Hardwick street proceed straight, turn left Kings Hotel enter Harding Street proceed straight, turn left. Allen Street proceed straight, turn left at Kirkland Street, turn right at Voortrekker street proceed straight Terminus enter approved Newcastle Taxi rank. Return same route to P1 Section7.

## **12.16** ROUTE 20

## MADADENI SHOPPING CENTRE TO ALL SECTIONS

From Madadeni Shoprite Shopping Centre to all Sections within Madadeni Township. Pick and drop to and from and turn to Madadeni Shoprite Shopping Centre.

## **12.17** ROUTE 21

# NEWCASTLE TAXI RANK TO NEWCASTLE TOWNLANDS

From Taxi Rank into Terminus Street turn left at Voortrekker Street turn left into Kirkland Street, turn left into Allen Street, proceed straight turn right at Drakensburg Drive proceed straight, via Monte Vista, turn left into Aquamarine Drive, turn right into Amethyst Road proceed straight turn right at Drakensburg Drive, turn left into Victoria Road proceed straight via Amajuba Lodge, Checkers Shopping Centre, turn right at robot into Allen Street pick and drop to and from. Return with same route to Newcastle Taxi Rank.



**REGION: ALL** 

## **12.18** ROUTE 23

#### FROM NEWCASTLE TAXI RANK TO MONDLO

From approved Taxi Rank in Newcastle proceed straight across Terminus Street into Voortrekker Street, turn left at Kirkland Street, turn right at Allen Street proceed straight, Via Arbor Park Suburb. Turn left enter N11 Road, Turn right into P483 Road via Osizweni to Utrecht, turn right at Utrecht Road intersection enter Road R34 Road. Proceed straight at Blood River proceed straight across R33 Road enter P54 Road to Nquthu, turn left at KwaGrace Shopping Centre proceed straight on that Road enter Mondlo. Turn left to Mondlo Taxi Rank. Return same route to Newcastle.

#### **12.19** ROUTE 28

#### FROM NEWCASTLE TO PONGOLA

From Newcastle Taxi Rank proceed straight across Terminus Street turn left at Kirkland Street turn right at Allen Street (Main Street) proceed straight via Arbor Park Suburb turn left enter N11 road, proceed straight turn right into R483 via Osizweni to Utrecht turn right at Utrecht road Intersection enter R34 road proceed straight turn left at Bloodriver Road intersection enter R33 and R34 proceed straight via Stilwater BP Garage turn right at cross road before reaching Vryheid proceed on R34 via Bhekzulu Township enter R69 road via Louwsburg turn left at Road intersection enter r66 road via Magudu, turn left enter N2 Road proceed straight enter Pongola Taxi Rank return same route to Newcastle.

## **12.20** ROUTE 29

## NEWCASTLE TAXI RANK TO DANNHAUSER

From Newcastle Taxi Rank enter Terminus Street, turn left at Voortrkker Street turn left Kirkland Street, turn right into Allen Street proceed straight via Arbor Park Suburb, turn right into N11 Road proceed straight via Ballengich turn left into R621 road to Skobarin Settlement proceed straight turn right enter Dannhauser Town turn left to Dannhauser approved taxi rank, return with same route to Newcastle.

## **12.21** ROUTE 30

## FROM NEWCASTLE TO VOLKRUST

From Newcastle Taxi Rank exit with Voltreker Street turn left to R34 Kirkland Street and turn left to 31 Allen Street turn left to N11 road Volkrust enter to Volkrust with Laingnek Street turn left to Sarel Cilliers Street and turn right into approved Volkrust Taxi Rank and return right with Louwes Street turn right to Laingsnek Street returning using the same route.

## **12.22** ROUTE 31

## FROM NEWCASTLE TO STANDERTON

From Newcastle Taxi Rank exit with Volktreker Street turn left to R34 Kirkland Street and turn left 31 Allen Street and turn to join road N11 to Volkrust to enter Volkrust with Laingsnek Street and turn left to Joubert and turn right to Danpienaar Street road R23enter Standerton with Botha Street turn right to Vry Street enter to approved Stranderton Taxi Rank exit with Andries Pretorius Street and return using the same route.

## **12.23** ROUTE 33

## FROM NEWCASTLE TO ERMELO

From Newcastle Taxi Rank exit with Volktrekker Street and turn left to 34 Kirkland Street and turn left to 31 Allen Street and turn left to join N11 Road to Volkrust enter to Volkrust with Laingsnek Street Aremesfort enter with N11 road to Ermelo with Kirk Street and turn right to Joubert Street and turn left to Ennis Street And turn right to Naude Street to Approved Ermelo Taxi Rank and return using the same route,



## 12.24 ROUTE 34

FROM NEWCASTLE TO PIET RETIEF

From Newcastle Taxi Rank exit with Volktrekker Street and turn left to R34 Kirkland Street and turn left to 31 Allen Street and turn left Volkrust Road N11 Road to Volkrust with Laingsnek Street and turn right to road R543 to Wakkerstroom to Amabola enter with R543 to Piet Retief enter with Kruger Street and turn with West End Street and turn left with Brand Street and turn left with Mark Street enter into approved Taxi Rank in Piet Retief and return using the same route.

## **12.25** ROUTE 36

FROM NEWCASTLE TO BETHAL

From Newcastle Taxi Rank exit with Voltrekker Street and turn left to R34 Kirkland Street and turn left to 31 Allen Street enter to Volkrust with Laingsnek to Ameefoort N11 enter with Scheping Street turn left to Sybrands Van Nie Kerk Street R39 to Margezon enter with R39 turn right to R17 turn right to R39 to Bethal turn left N17 Ermelo Road enter to Bethal Schweping Street turn left to Church Street turn left and turn right to Cler Street to approved Taxi Rank to Bethal and return using the same route.

## 12.26 ROUTE 37

FROM NEWCASTLE TO MEMEL

From Newcastle Taxi Rank exit Voltrekker Street turn left to 34 Kirk Street turn left to 31 Allen Street and turn left to road R34 to Memel turn right with Eelifees Street to Approved Memel Taxi Rank and return using the same route.

## **12.27** ROUTE 38

FROM NEWCASTLE TO VREDE

From Newcastle Taxi Rank exit with Volktrekker Street turn left to 34 Kirkland Street turn left to 31 Allen Street and turn left to Vrede and turn right to R543 turn left with Kerk Street and turn right with Cillers Street to Approved Vrede Taxi Rank and return using the same route.

## **12.28** ROUTE 39

FROM NEWCASTLE TO FRANKFORT

From Newcastle Taxi Rank exit with Volktrekker Street and turn left to 34 Kirkland Street and turn left to 31 Allen Street and turn left to road R34 turn right to R103 and turn left to R34 enter with back street Frankfort with right and turn right Namahadi Street enter into Approved Taxi Rank in Franfort and return using the same route

## **12.29** ROUTE 41

FROM NEWCASTLE TO AMERSFOORT

From Newcastle Taxi Rank exit with Terminus Street turn left with 34 Kirkland Street and turn left to 31 Allen Street and join N11 road to Volkrust enter Volkrust with Laingsnek Street N11 Amersfoort enter with Scheding Street into Approved Taxi Rank and return.

## **12.30** ROUTE 42

FROM NEWCASTLE TO NORMANDIEN

From Newcastle Taxi Rank exit with Terminus Street turn left with Sutherland Street turn right with Scott Street to Lennoxton with Road P39 to Normandien pick and drop returning using same route.



REGION: ALL

#### **12.31** ROUTE 46

FROM MADADENI CHECKERS TO GERMISTON

From Madadeni Checkers left to Beerwhoale turn right between section 5 and section 2 turn right to Majuba College pass Magistrate Office proceed to turn right at Ingagane River proceed to Matukuza robot proceed straight via Railway Station Karbochem turn left enter road N11 and turn right into Allen Street to Newcastle left R34 right R103 right N3 right M2 North left to Railway Street Germiston Taxi Rank and return.

# **12.32** ROUTE 35

FROM NEWCASTLE TO WITBANK

From Newcastle Taxi Rank exit with Voltrekker Street and turn left to 34 Kirkland Street and turn left into 31 Allen Street enter Volkrust with Laingsnek Street to Amesfoort N11 enter with Scheoing Street turn left to Sybrand Van Nie Kerk Street R39 to Margezon enter with R39 turn right to R17 turn left to R39 to Bethal enter with R545



LGKZNG13-2017-JUL **REGION: ALL** 

**Application Number: APP0090111** 

3) Applicant: B GUMEDE ID NO. 7801145518084

Association: MTWALUME TAXI ASSOCIATION

Gazette Number: LGKZNG13-2017-JUL 2)

4) **Applicant Address:** P.O BOX 845 **HIBBERDENE** 

4220

5) Existing Licence Holder: MP MALULEKA

**ID NO.** 6108145510082

**Existing Licence Holder Address:** 

PO BOX 563 MONTCLARE **DURBAN** 4004

Type of application: NORMAL TRANSFER

**Operating Licence Number:** 8)

LGKZN1003000438

Vehicle Type: MINIBUS 10) 1 X 15 (SEATED) + 0 (STANDING)

11) Region: UGU-OGWINI

12.1

FROM MTWALUME TAXI RANK, ALONG OLD MAIN ROAD PORT SHEPSTONE AND HIBBERDENE TURN LEFT INTO HIBBERDENE SPAR TAXI RANK DROP AND PICK UP THEN TURN LEFT INTO PORT SHEPSTONE OLD MAIN ROAD ALONG RIGHT TURN INTO BAISLY STREET RIGHT TURN INTO CONNOR STREET ALONG LEFT TURN INTO REYNOLD STREET ALONG LEFT TURN INTO NELSON MANDELA AVENUE ALONG RIGHT TURN INTO PORT SHEPSTONE TAXI RANK.

-OR-

ALONG OLD MAIN ROAD, RIGHT TURN INTO ANGLICAN CHURCH ROAD ALONG LEFT TURN INTO NELSON MANDELA AVENUE ALONG RIGHT TURN INTO PORT SHEPSTONE TAXI RANK OR ALONG MARBURGH ROAD INTO FACTORIES DROP AND PICK BACK INTO PORT SHEPSTONETAXI RANK.

12.2 FROM MTWALUME ALONG OLD MAIN ROAD UMZINTO RIGHT TURN INTO MTWALUME STATION NO.79,LEFT TURN INTO N2 FREEWAY LEFT TURN INTO IFAFA BEACH NO.84 DROP AND PICK UP BACK TO N2 FREEWAY ALONG LEFT TURN INTO PARK RYNIE UMZINTO 104 ALONG WEST OF PARK RYNIE TO UMZINTO, RIGHT TURN INTO UMZINTO ALONG LEFT TURN INTO UMZINTO TAXI RANK.

-OR-

FROM MTWALUME TAXI RANK LEFT TURN INTO UMZINTO OLD MAIN ROAD ALONG LEFT TURN INTO ESPERANZA MAIN ROAD TO UMZINTO ALONG RIGHT INTO UMZINTO MAIN ROAD ALONG RIGHT TURN INTO UMZINTO TAXI RANK OR RIGHT TURN INTO PARK RYNIE OLD MAIN ROAD ALONG SCOTTBURGH HOSPITAL RIGHT TURN INTO SCOTTBURGH HOSPITAL RIGHT TURN INTO SCOTTBURGH TAXI RANK DROP OFF OR ALONG PENNINGTON DROP OFF RENISHAW STATION BACK TO UMZINTO TAXI RANK.

# RETURN JOURNEY

ALONG MAIN ROAD UMZINTO LEFT TURN INTO PARK RYNIE ROAD RIGHT TURN INTO N2 FREEWAY ALONG LEFT TURN INTO IFAFA BEACH 84 DROP BACK INTO N2 FREEWAY LEFT TURN INTO UMZUMBE RIGHT TURN ALONG MTWALUME 79 LEFT TURN INTO PORT SHEPSTONE OLD MAIN ROAD ALONG RIGHT TURN INTO MTWALUME TAXI RANK.

-OR-

RETURN FROM UMZINTO TAXI RANK ALONG MAIN ROAD RIGHT TURN INTO HIBBERDENE OLD MAIN ROAD ALONG RIGHT TURNS MTWALUME TAXI RANK.

12.3 ALONG MTWALUME TAXI RANK TO HIBBERDENE LEFT TURN INTO UMZINTO OLD MAIN ROAD, RIGHT TURN INTO MTWALUME STATION 79 RIGHT TURN INTO N2 FREEWAY ALONG LEFT TURN INTO HIBBERDENE SPAR TAXI RANK.



LGKZNG13-2017-JUL REGION: ALL

1.7 FROM MTWALUME TAXI RANK TO UNZUMBE

ALONG ISIPOFU ROAD P73 ALONG LEFT TURN INTO PEAKSTONE D895, ALONG LEFT TURN MSWILILI D946, ALONG RETURN FROM KWAHLONGWA STORE PICK AND DROP BACK TO MORRISONS CLINIC TAXI RANKD949 LEFT TURN INTO ETSHENI D950 PICK AND DROP ALONG KWAHLONGWA TRIBAL AUTHORITY TO HIBBERDENE.

-OR-

ALONG KWAHLONGWA TRIBAL AUTHORITY ROAD RIGHT TURN INTO PORT SHEPSTONE OLD MAIN ROAD RIGHT TURN INTO BAISLY STREET ALONG LEFT TURN INTO CONNOR STREET ALONG RIGHT TURN TO REYNOLD STREET ALONG LEFT TURN TO PORT SHEPSTONE TAXI RANK.

RETURN JOURNEY

USE THE SAME ROUTES AS ABOVE. ALL LOCAL ROUTES DROP AND PICK UPS.

12.5 FROM MTWALUME TAXI RANK, TURTON, ALONG ISIPOFU ROAD UP TO THE N2 ALONG THE N2, INTO M4 (ALBERT LUTHULI FREEWAY), LEFT INTO MOORE ROAD OFF-RAMP, RIGHT INTO WARWICK AVENUE, LEFT INTO ETNA LANE AND PROCEED TO AN APPROVED TAXI RANK AT THE CORNER OF CANONGATE ROAD AND WARWICK AVENUE AND RETURN AS PER 1.1.

FROM AN APPROVED TAXI RANK AT THE CORNER OF WARWICK AVENUE AND CAONGATE ROAD, LEFT INTO WARWICK AVENUE, RIGHT INTO ALICE STREET, RIGHT INTO MARKET ROAD, LEFT INTO MOORE ROAD, INTO M4 (ALBERT LUTHULI FREEWAY) ALONG THE M4, INTO THE M2 AND PROCEED AS DESCRIBED IN 1, TO THE MTWALUME TAXI RANK.

12.6 FROM MTWALUME TAXI RANK, ALONG ISIPOFU ROAD TO OLD MAIN ROAD (PORT SHEPSTONE AND HIBBERDENE) LEFT INTO HIBBERDENE SPAR TAXI RANK (DROP AND PICK UP)LEFT INTO PORT SHEPSTONE OLD MAIN ROAD, TURN RIGHT INTO BAISLY STREET, RIGHT INTO CONNOR STREET, LEFT INTO REYNOLD STREET, LEFT INTO NELSON MANDELA AVENUE, RIGHT INTO PORT SHEPSTONE TAXI RANK.

lor

ALONG MAIN ROAD, RIGHT INTO ANGLICAN CHURCH ROAD, LEFT INTO NELSON MANDELA AVENUE, RIGHT INTO PORT SHEPSTONE TAXI RANK.

ALONG MARBURGH ROAD INTO INDUSTRIAL AREA, DROP AND PICK AND RETURN INTO PORT SHEPSTONE TAXI RANK ALONG THE SAME ROUTE.

RETURN JOURNEY

ALONG NELSON MANDELA AVENUE RIGHT INTO REYNOLD STREET, LEFT INTO ACKEN STREET LEFT INTO DURBAN OLD MAIN ROAD TO HIBBERDENE AND INTO ISIPOFU OLD MAIN ROAD TO UMZUMBE MAGESTERIAL DISTRICT COURT AT TURTON INTO MTWALUME TAXI RANK.

LEFT INTO ISIPOFU ROAD TO MABHELENI SHAYA MOYA TAXI RANK, DROP AND PICK UP, AND RETURN TO MTWALUME TAXI RANK.

OR

FROM MTWALUME TAXI RANK ALONG KWAHLONGWA TRIBAL AUTHORITY ROAD, RIGHT INTO PORT SHEPSTONE OLD MAIN ROAD, RIGHT INTO BAISLY STREET, LEFT INTO CONNOR STREET ALONG RIGHT INTO REYNOLD STREET INTO PORT SHEPSTONE TAXI RANK AND RETURN ALONG SAME ROUTE INTO REVERSE.



LGKZNG13-2017-JUL

**REGION: ALL** 

1) Application Number: APP0090113

 Applicant: RG SINGH ID NO. 5708260163087

Association: DURBAN & DISTRICT TAXI ASSOCIATION

2) Gazette Number: LGKZNG13-2017-JUL4) Applicant Address:

) Applicant Address: 17 BRUSHER PLACE NEWLANDS EAST KWAZULU NATAL 4051

5) Existing Licence Holder: B SINGH

**ID NO.** 5506095080082

6) Existing Licence Holder Address:

BLOCK G PRETORIA KWA-ZULU NATAL 0122

7) Type of application: DECEASED TRANSFER

8) Operating Licence Number: LKNKZN0110466

9) Vehicle Type: NOT AVAILABLE

11) Region: DURBAN CENTRAL

**10)** 1 X 15 (SEATED) + 0 (STANDING)

# 12.1 ROUTE 1.

FROM DURBAN TO PIETERMARITZBURG

#### Inbound

From Approved Taxi Rank on Alice Street, turn right into Grey Street, and from Approved Taxi Rank 38, Grey Street, proceed along Grey Street, turn right into Leopold Street, into Cannongate Road, right into N3, along the N3, and arriving at off-ramp indicating Pietermaritzburg, turn left into Greytown Road, proceed up until arriving at Market Square on Church Street and Rank.

#### CONDITIONS

Passengers to be dropped off only at designated Minibus Taxi stopping area is and no picking us of passengers in the Pinetown area.

#### Outbound

From Market Square Rank, proceed along Church Street, right into N3, proceed along N3, left M13, left Old Main Road, right Crompton Street, left into M13, left into N3, left into Berea Road North, into Old Dutch Road, becoming Alice Street, into Rank 22. from Rank 38, proceed along Alice Street, into left Albert Street, left into Lorne Street, left Grey Street and Rank

# 12.2 ROUTE 2.

# FROM DURBAN TO GREYTOWN

# Inbound

From Approved Taxi Rank on Alice Street Rank 22, turn right into Grey Street, and from Approved Taxi Rank 38 on Grey Street, proceed along Grey Street, turn right into Leopold Street, into Cannongate Road, right into N3, proceed along the N3, and arriving at off-ramp indicating Pietermaritzburg, turn right Greytown Road, proceed along Greytown Road, into Greytown and rank.

#### Outbound

From Greytown Rank, proceed along Greytown Road, left into N3, proceed along N3, left M13, left Old Main Road, right Crompton Street, left M13, left N3, left Berea Road North, into Old Dutch Road, becoming Alice Street, into Rank 22, Rank 38, proceed along Alice Street, left Albert Street, left Lorne Street, left Grey Street and rank



**REGION: ALL** 

## 12.3 ROUTE 3.

FROM DURBAN TO BULWER

Inbound

From Approved Taxi Rank on Alice Street Rank 22, turn right into Grey Street, and from Approved Taxi Rank 38 on Grey Street proceed along Grey Street, turn right into Leopold Street, into Cannongate Road, right into N3, along the N3, from the N3 drive along the road to Bulwer

# Outbound

From Bulwer drive along towards the N3, turn right into N3, proceed along N3, and turn left Old Main Road, right Crompton Street, left into M13, left into N3, left into Berea Road North, into Old Dutch Road, becoming Alice Street, into Rank 22, Rank 38, proceed along Alice Street, left into Albert Street, left into Lorne Street, left into Grey Street and rank.

## **12.4** ROUTE 00

CHARTER SERVICE

FROM DURBAN & DISTRICT TAXI RANK TO POINT WITHIN THE PROVINCE OF KZN ONLY. NO PICKING UP OR SETTING DOWN OF PASSENGERS EN ROUTE.



LGKZNG13-2017-JUL **REGION: ALL** 

**Application Number: APP0090115** 

3) Applicant: HP NJILO **ID NO.** 5908245466080

Association: ZAKHELE TAXI OWNERS ASSOCIATION

Gazette Number: LGKZNG13-2017-JUL 2)

4) Applicant Address: P.O. BOX 27678 **UMZINTO** KWAZULU-NATAL

5) **Existing Licence Holder: NOT APPLICABLE** 

**ID NO. NOT APPLICABLE** 

6) **Existing Licence Holder Address:** NOT APPLICABLE

Type of application: NEW OPERATING LICENCE 7)

Vehicle Type: MINIBUS

**Operating Licence Number:** 8) LGKZN1003000458

10) 1 X 15 (SEATED) + 0 (STANDING)

11) Region: UGU-OGWINI

FROM ZAKHELE TAXI RANK TO POINT WITHIN THE PROVINCE OF KZN ONLY. 12.1 NO PICKING UP OR SETTING DOWN OF PASSENGERS EN ROUTE.

12.2 FROM APPROVED TAXI RANK AT KENTERTO ALONG D595, INTO P729, PASSING THROUGH BHOBHOBAO, MPONDO AND SIJAHILI, INTO AND ALONG R612 TO UMZINTO TAXI RANK.

FROM UMZINTO TAXI RANK RETURN TO R612, RIGHT INTO R612, AND RETURN TO KENTERTON TAXI RANK ALONG THE FORWARD ROUTE IN REVERSE

FROM APPROVED TAXI RANK IN KENTERTON D971, RIGHT INTO R612 TO UMZINTO TAXI RANK AND RETURN ALONG THE FORWARD, ROUTE IN REVERSE

FROM APPROVED TAXI RANK AT KENTERTON ALONG D691, INTO R612 TO UMZINTO TAXI RANK AND RETURN ALONG THE, FORWARD ROUTE IN REVERSE

FROM APPROVED TAXI RANK AT KENTERTON ALONG D307, INTO R612 TO UMZINTO TAXI RANK AND RETURN ALONG THE, FORWARD ROUTE IN REVERSE

- FROM APPROVED TAXI RANK IN KENTERTON, RIGHT INTO AND ALONG R612, TO HIGHFLATS TAXI 12.3 RANK AND RETURN ALONG THE FORWARD ROUTE IN REVERSE
- 12.4 FROM APPROVED TAXI RANK AT KENTERTON ALONG D180, PASS THROUGH MBIYANE, KWAMVUMBU AND KWA MHLONGO, TURN INTO D336, PASS THROUGH ENDLINI EBOVU AND ETIYENI (PICK UP AND SETTING DOWN IS SUBJECT TO CONDITION 5), PROCEED ALONG D336, TURN LEFT INTO R612, PROCEED TO IFAFA GATEAPPROVED TAXI RANK, OFF LOAD, LOAD, AND RETURN ALONG THE FORWARD ROUTE IN REVERSE
- 12.5 KENTERTON - DURBAN.

2. FROM APPROVED TAXI RANK AT KENTERTON ALONG ANY OF THE ROUTES IN 1 UP TO THE R612 TO UMZINTO TAXI RANK (DROPPING OFF ONLY) AND RETURN TO R612, LEFT INTO THE R102 AND PROCEED TO THE GJ CROOKS HOSPITAL AT SCOTTSBURGH (DROPPING OFF ONLY), PROCEED ALONG R102, LEFT INTO D188, RIGHT INTO N2 AND PROCEED DIRECT TO DURBAN, ÁLONG THE N2, WHICH BECOMES THE N4 FREEWAY, LEFT INTO MOORE ROAD, RIGHT INTO WARWICK AVENUE AND PROCEED TO RANK 292/4 OFF WARWICK AVENUE AND RETURN ALONG WARWICK AVENUE, RIGHT INTO ALICE STREET, RIGHT INTO MARKET STREET, PROCEED DIRECT INTO THE M4, RETURN ALONG THE FORWARD ROUTE IN REVERSE.



LGKZNG13-2017-JUL

**REGION: ALL** 

**Application Number: APP0090117** 

3) Applicant: RG SINGH ID NO. 5708260163087

Association: DURBAN & DISTRICT TAXI ASSOCIATION

2)

4)

**NEWLANDS EAST** KWAZULU NATAL 4051

Existing Licence Holder: B SINGH

ID NO. 5506095080082

**Existing Licence Holder Address:** 

**BLOCK G** BLOCK G **PRETORIA** KWA-ZULU NATAL 0122

**Applicant Address:** 

17 BRUSHER PLACE

Type of application: DECEASED TRANSFER AND NEW 8) 7)

**OPERATING LICENCE** 

9) Vehicle Type: MINIBUS Operating Licence Number: LKNKZN0110465

Gazette Number: LGKZNG13-2017-JUL

1 X 22 (SEATED) + 0 (STANDING)

11) Region: DURBAN CENTRAL

#### ROUTE 1. 12.1

FROM DURBAN TO PIETERMARITZBURG

#### Inbound

From Approved Taxi Rank on Alice Street, turn right into Grey Street, and from Approved Taxi Rank 38, Grey Street, proceed along Grey Street, turn right into Leopold Street, into Cannongate Road, right into N3, along the N3, and arriving at off-ramp indicating Pietermaritzburg, turn left into Greytown Road, proceed up until arriving at Market Square on Church Street and Rank.

#### CONDITIONS

Passengers to be dropped off only at designated Minibus Taxi stopping area is and no picking us of passengers in the Pinetown area.

From Market Square Rank, proceed along Church Street, right into N3, proceed along N3, left M13, left Old Main Road, right Crompton Street, left into M13, left into N3, left into Berea Road North, into Old Dutch Road, becoming Alice Street, into Rank 22. from Rank 38, proceed along Alice Street, into left Albert Street, left into Lorne Street, left Grey Street and Rank

#### ROUTE 2 12.2

# FROM DURBAN TO GREYTOWN

Inbound

From Approved Taxi Rank on Alice Street Rank 22, turn right into Grey Street, and from Approved Taxi Rank 38 on Grey Street, proceed along Grey Street, turn right into Leopold Street, into Cannongate Road, right into N3, proceed along the N3, and arriving at off-ramp indicating Pietermaritzburg, turn right Greytown Road, proceed along Greytown Road, into Greytown and rank.

#### Outbound

From Greytown Rank, proceed along Greytown Road, left into N3, proceed along N3, left M13, left Old Main Road, right Crompton Street, left M13, left N3, left Berea Road North, into Old Dutch Road, becoming Alice Street, into Rank 22, Rank 38, proceed along Alice Street, left Albert Street, left Lorne Street, left Grey Street and rank



GAZETTE LGKZNG13-2017-JUL REGION: ALL

## 12.3 ROUTE 3.

FROM DURBAN TO BULWER

Inbound

From Approved Taxi Rank on Alice Street Rank 22, turn right into Grey Street, and from Approved Taxi Rank 38 on Grey Street proceed along Grey Street, turn right into Leopold Street, into Cannongate Road, right into N3, along the N3, from the N3 drive along the road to Bulwer

# Outbound

From Bulwer drive along towards the N3, turn right into N3, proceed along N3, and turn left Old Main Road, right Crompton Street, left into M13, left into N3, left into Berea Road North, into Old Dutch Road, becoming Alice Street, into Rank 22, Rank 38, proceed along Alice Street, left into Albert Street, left into Lorne Street, left into Grey Street and rank.



LGKZNG13-2017-JUL REGION: ALL

1)	Application Number: APP0090118	2)	Gazette Number: LGKZNG13-2017-JUL		
3)	Applicant: DL HLABISA ID NO. 6108105812080 Association: INSELENI TAXI ASSOCIATION	4)	Applicant Address: P O BOX 81179 EMPANGENI 3882		
5)	Existing Licence Holder: NOT APPLICABLE ID NO. NOT APPLICABLE	6)	Existing Licence Holder Address: NOT APPLICABLE		
7)	Type of application: NEW OPERATING LICENCE	8)	Operating Licence Number: NOTAVAILABLE		
9)	Vehicle Type: MINIBUS	10)	1 X 15 (SEATED) + 0 (STANDING)		
11)	Region: UTHUNGULU				
12.1	NSELENI TO RICHARDS BAY.				
	ROUTE 1. FROM NSELENI TAXI RANK INTO N2, INTO R34 AN BRACKEHAM ROAD, INTO ALTON ROAD, INTO BURICHARDS BAY TAXI RANK AND RETURN.				
12.2	NSELENI TO MTUBATUBA.				
	NSELENI TAXI RANK TURN LEFT INTO N2, PROCE PROCEED TO MTUBATUBA TAXI RANK AND RETU		NG N2 AND TURN RIGHT INTO R102 &		
12.3	NSELENI INTO N2, PROCEED ALONG N2, TURN LEFT INTO MKHUZE TAXI RANK AND RETURN.				
12.4	NSELENI TAXI RANK TO EMPANGENI TURN RIGHT JOINING N2 SOUTH DRIVING TO EMPANGENI RAIL, TURN RIGHT LEAVING N2 TO R34 ROAD TO EMPANGENI RAIL, TURN LEFT TO MAIN ROAD THEN TURN RIGHT BY USING TANNER ROAD, LEAVE TANNER ROAD STRAIGHT TO THE TAXI RANK AT EMPANGENI RAIL, THEN DRIVE TO EMPANGENI UP TOWN BY USING TANNER ROAD, TURN LEFT JOINING MAXWELL STREET, TURN LEFT TO EMPANGENI TAXI RANK AND RETURN.				
12.5	NSELENI TO MKHOMA.				
	FROM NSELENI TAXI RANK INTO BHEJANE ROAD UP PASSENGERS), MKHOMA TAXI RANK AND RE		EED ALONG BHEJANE, PASS MKHOMA (PICK		
12.6	NSELENI TO MABHUYENI.				
	FROM NSELENI TAXI RANK USING BHEJANE ROA PROCEED TO EMPANGENI AS PER ROUTE 4 ABC		ABHUYENI (PICK UP PASSENGER), RETURN OR		
12.7	NSELENI TO KWANGWANASE.				
	FROM NESLENI INTO N2, PROCEED ALONG N2 PA PROCEED INTO KWANGWANASE TAXI RANK AND				
	·				



LGKZNG13-2017-JUL

**REGION: ALL** 

1) Application Number: APP0090119

 Applicant: VB DLAMINI ID NO. 6501315655085

Association: MADADENI TAXI OWNERS ASSOCIATION

P O BOX 10721

2)

4)

NEWCASTLE KWAZULU-NATAL

Applicant Address:

2940

5) Existing Licence Holder: NOT APPLICABLE

**ID NO. NOT APPLICABLE** 

6) Existing Licence Holder Address:

NOT APPLICABLE

7) Type of application: NEW OPERATING LICENCE

8) Operating Licence Number: LKNKZN0129988

Gazette Number: LGKZNG13-2017-JUL

9) Vehicle Type: MINIBUS

10) 1 X 13 (SEATED) + 0 (STANDING)

11) Region: AMAJUBA

#### **12.1** ROUTE 11

SIBHASHA (KILBARCHAN)

From Newcastle Taxi Rank, turn left into Terminus Street, Turn right at Voortrekker Street, turn left at Kirkland Street, and turn right at Allen Street.

OR

ALTERNATIVE

From Newcastle Taxi Rank, turn right at Terminus Street, turn left at Sutherland Street, turn left at Hospital via Provincial Hospital Newcastle Prison turn right into Allen Street, proceed turn right intoN11 Ladysmith Road, turn right to Indian Village return same route across N11, left into Kilbarchen Village, turn left at 4th Avenue return same route turn left into Ingagane Road, turn left to Kilbarchen Golf Club return same route turn left, at Buthelezi Street via Old PowerStation. Proceed straight into Ingagane Township; turn left into Ingagane Club into 3rd Avenue at Ingagane Township Office return with same route to Madadeni.

#### ALTERNATIVE ROUTE

From Newcastle Taxi Rank proceed across Terminus Street, turn left at Voortrekker Street, turn right at Kirkland Street, proceed straight turn left at Sutherland Street via Pick 'N Pay Shopping center via Technikon SA. Turn left at Hospital Street proceed straight turn right Allen Street via Arbor Park Suburb, turn left enter N11 turn right into P483 Road to Madadeni, Osizweni and Utrecht, turn right Karbochem via Karbochem proceed straight via Roy Point Cemetery, proceed straight enter Vezibuhle Settlement (known as Empongpongweni) return with the same route to Newcastle approved Taxi Rank.

#### ALTERNATIVE TO ROUTE 11

Turn right to Ballangeigch and return and turn left toVezibuhle

#### **12.2** ROUTE 13

#### IMPONDO/BAHI OKAZI

From Newcastle approved Taxi Rank, turn right at Terminus street, turn left at Gurtherland Street, turn right at Scotts Street, via Pick'n Pay Shopping Centre, proceed straight via Capricorna Hotel, enter Boundary Street at Lenoxton Township, proceed via Caltex Garage (Petrol), via Richview Civic Hall, via Bab's Scrap yard, via Ncandu Combined School, turn left at Chemsford Road, via Farmers Association Auction Sale, turn right to Road D502 to Ekuseni Youth Development Centre, enter Chempsford Road, proceed straight. At Chempsford Dam, turn right into Road R621 to Bahlokazi High School. Return with the same Road R621 from Haigh School via Chemsford Water Works. Return with the same route from Gijima School R621, turn right at Chelmsford Dam. Return with the same route to Newcastle approved Taxi Rank.



GAZETTE LGKZNG13-2017-JUL REGION: ALL

## 12.3 ROUTE 15

#### FROM NEWCASTLE TAXI RANK AND FROM MADADENI SECTION 6 TO VRYHEID

From Newcastle Taxi Rank in Newcastle proceed straight across Terminus Street, into Voortkrekker Street, turn left at Kirkland street, turn right at Allan Street (Main Street) proceed straight via Arbor Park Suburbs, turn left enter N11 Road proceed straight, turn right into P483 proceed straight turn left at Cavan robot to (pick up point) Section 6 return the same road to Cavan robot, turn left at Robot, enter P483 road, via Osizweni to Utrecht, turn right at Utrecht road intersection enter R34 road proceed.

#### **12.4** ROUTE 16

#### NEWCASTLE TO ESTCOURT

From Newcastle approved Taxi Rank, turn right at Voortrekker, turn left to Kirkland Street, turn right enter Allen Street, turn right to N11, turn left to Helpmekkar, turn to Peters Road, turn right to Colense Road, turn left to R103, enter Alexandra Road, turn right to Harding street enter approved Estcourt Taxi rank. Return with the same route to Newcastle.

#### **12.5** ROUTE 17

#### NEWCASTLE TO LADYSMITH

From Newcastle approved Taxi Rank proceed across Terminus Street enter Voortrekker Street turn left at Kirkland Street, turn right enter Allen Street, turn right to N11 join Crawchaw Street, turn left enter Ladysmith approved Taxi Rank return with the same route to Newcastle.

## **12.6** ROUTE 18

# NEWCASTLE TO PITERMARITZBURG

From Newcastle approved Taxi rank proceed across Terminus Street, enter Voortkekker Street, turn left to Kirkland Street, turn right enter Allen Street, turn left to N11, turn left to Helpmekkar Road, turn right to Peters Road through Industrial, turn right to Colenso Road, turn right toN3, turn left to Church Street, turn left to East Street enter Pietermaritzburg approved Taxi Rank. Return with the same route to Newcastle.

# **12.7** ROUTE 20

# MADADENI SHOPPING CENTRE TO ALL SECTIONS

From Madadeni Shoprite Shopping Centre to all Sections within Madadeni Township. Pick and drop to and from and turn to Madadeni Shoprite Shopping Centre.

#### **12.8** ROUTE 21

# NEWCASTLE TAXI RANK TO NEWCASTLE TOWNLANDS

From Taxi Rank into Terminus Street turn left at Voortrekker Street turn left into Kirkland Street, turn left into Allen Street, proceed straight turn right at Drakensburg Drive proceed straight, via Monte Vista, turn left into Aquamarine Drive, turn right into Amethyst Road proceed straight turn right at Drakensburg Drive, turn left into Victoria Road proceed straight via Amajuba Lodge, Checkers Shopping Centre, turn right at robot into Allen Street pick and drop to and from. Return with same route to Newcastle Taxi Rank.



GAZETTE LGKZNG13-2017-JUL REGION: ALL

#### 12.9 ROUTE 24

#### FROM NEWCASTLE TAXI RANK TO NQUTHU

From approves Taxi Rank in Newcastle proceed straight across Terminus Street into Vootrekker Street, turn left at Kirkland Street, turn right at Allen street proceed straight, via Arbor Park Suburb, turn left enter N11 Road then turn right into P483 Road via Osizweni Road to Utrecht, turn right at Utrecht Road intersection enter R34 Road. Proceed straight at Blood river crossroad proceed across R33 Road enter P54 Road to Nquthu approved Taxi Rank destination, Return same route to Newcastle.

#### **12.10** ROUTE 25:

#### FROM NEWCASTLE TO PAULPIETERSBURG

From Newcastle Taxi Rank, proceed straight across Terminus Street into Voortrekker Street proceed straight, turn left at Kirkland Street, turn right at Allen Street proceed straight via Arbor Park Suburb, turn left enter N11 Road proceed straight, turn right into P483 via Osizweni to Utrecht, turn right at Utrecht Road intersection enter R34 road proceed straight, turn left at Blood River enter R33 Road and R34 proceed straight to Vryheid, turn left at Stilwater BP Garage proceed straight enter R33 road to Paulpietersburg turn right at Kruger Street proceed straight enter Paulpietersburg Taxi Rank. Return same route to Newcastle.

#### **12.11** ROUTE 25:

#### FROM NEWCASTLE TO PAULPIETERSBURG

From Newcastle Taxi Rank, proceed straight across Terminus Street into Voortrekker Street proceed straight, turn left at Kirkland Street, turn right at Allen Street proceed straight via Arbor Park Suburb, turn left enter N11 Road proceed straight, turn right into P483 via Osizweni to Utrecht, turn right at Utrecht Road intersection enter R34 road proceed straight, turn left at Blood River enter R33 Road and R34 proceed straight to Vryheid, turn left at Stilwater BP Garage proceed straight enter R33 road to Paulpietersburg turn right at Kruger Street proceed straight enter Paulpietersburg Taxi Rank. Return same route to Newcastle.

#### **12.12** ROUTE 27:

# FROM NEWCASTLE TO EMPANGENI

From Madadeni Section 6 and Newcastle Taxi Rank. From Newcastle Taxi Rank proceed across Terminus Street into Voortrekker Street, turn left at Kirkland Street, turn right at Allen Street proceed straight via Arbor Park Suburb, turn left into N11 road proceed straight turn right to P483 road via Blaaubosch Osizweni to Utrecht, turn right at Utrecht Road intersection enter R34 road proceed straight turn left at Bloodriver enter R33 road and R34 proceed straight via Stilwater BP Garage on road to Vryheid, turn right at cross roads before entering Vryheid proceed on R34 road via Vryheid proceed straight via Melmoth, turn left at Enkwalini Ndundulu Area proceed straight on R34 enter Empnageni Main Road turn right at Boxer Shopping Center enter "A" Taxi Rank Empangeni, return same route to Madadeni Section 6 Newcastle

#### **12.13** ROUTE 39

# FROM NEWCASTLE TO FRANKFORT

From Newcastle Taxi Rank exit with Volktrekker Street and turn left to 34 Kirkland Street and turn left to 31 Allen Street and turn left to road R34 turn right to R103 and turn left to R34 enter with back street Frankfort with right and turn right Namahadi Street enter into Approved Taxi Rank in Franfort and return using the same route



**REGION: ALL** 

**12.14** ROUTE 42

FROM NEWCASTLE TO NORMANDIEN

From Newcastle Taxi Rank exit with Terminus Street turn left with Sutherland Street turn right with Scott Street to Lennoxton with Road P39 to Normandien pick and drop returning using same route.

**12.15** ROUTE 43

FROM NEWCASTLE TO UTRECHT

From Newcastle Taxi Rank with Vortrekker Street turn left to 34 Kirkland Street and turn left to 31 Allen Street and turn left to join N11 road turn right to Utrecht Road and turn left to Utrecht into Approved Taxi Rank and return back using the same route.



LGKZNG13-2017-JUL REGION: ALL

1)	Application Number: APP0090123	2)	Gazette Number: LGKZNG13-2017-JUL
3)	Applicant: TR MDLALOSE ID NO. 8207185239087 Association: GLUCKSTADT TAXI OWNERS ASSOCIATION	4)	Applicant Address: PO BOX 46 SWART MFOLOZI KWAZULU -NATAL 3115
5)	Existing Licence Holder: NOT APPLICABLE ID NO. NOT APPLICABLE	6)	Existing Licence Holder Address: NOT APPLICABLE
7)	Type of application: NEW OPERATING LICENCE	8)	Operating Licence Number: NOTAVAILABLE
9)	Vehicle Type: MINIBUS	10)	1 X 13 (SEATED) + 0 (STANDING)
11)	Region: ZULULAND		
12.1	GLUCKSTADT START POINT FROM GLUCKSTADT A NTABANKULU TO JOIN P219 PASS GLUCKSTADT S LENJANE AND SHOBA AND PROCEED TO EAST ST TURN LEFT INTO PLAZA TAXI RANK AND RETURN A	TORE REET	TO JOIN R34 AND TURN RIGHT TO PASS AND TURN RIGHT INTO CHURCH STREET,
12.2	NHLOPHENI START POINT FROM ENHLOPHENI AR KWAMLAMBO, ZWELISHA AND WITPOS AND RETUI R34 TO TURN LEFT AND GO STRAIGHT PASS WHIT GLUCKSTADT AND ALIGHT ONLY, AND AT LENJANI AND CHURCH STREET, TURN RIGHT GO 1/4 KM, TUTHE SAME ROAD TO NHLOPHENI.	RN TO E MFC E AND	ENHLOPHENI ROAD, GO STRAIGHT TO JOIN DLOZI GARAGE, AND PROCEED TO PROCEED STRAIGHT TO JOIN EAST STREET
12.3	SWART MFOLOZI FROM SWART MFOLOZI AND JOI AND TURN RIGHT AND PROCEED AT LENJANE ANI LEFT TO PLAXA TAXI RANK AND RETURN WITH TH	SHO	BA, ENTER EAST STREET TURN RIGHT 1/4KM,
12.4	MPEMBENI START POINT FROM MPEMBENI INTO F RIGHT INTO P220 ROAD, TO MSAGWENI STORE, TI JOIN EAST STREET TURN RIGHT GO 1/4KM, TURN SAME ROAD TO MPEMBENI.	JRN LE	EFT TO JOIN R34, PASS LENJANE STORE, TO
12.5	FROM DUVELA ALONG P487 AND PASS WARMBAT AND JOIN R34 AND TURN RIGHT AND PASS LENJA GO 1/4KM, TURN RIGHT TO PLAZA TAXI RANK AND	NE AN	D SHOBA TO JOIN EAST STREET TURN RIGHT
12.6	DLEBE START POINT FROM DLEBE AND JOIN D171 TURN RIGHT TO PASS THWASANA HOSPITAL, NHL TURN RIGHT PASS WHITE UMFOLOZI GARAGE, GL CHURCH STREET TURN RIGHT 1/4KM, TURN LEFT ROAD TO DLEBE.	AZATS	SHE STORE AND PROCEED TO JOIN R34 AND TADT, LENJANE TO JOIN EAST STREET TO
12.7	GWEBU START POINT FROM GWEBU ROAD ALONG ALONG D304, D37, D42, P14-4 TO D34-3 TO JOIN EA RIGHT 1/4 KM, TURN LEFT TO PLAZA TAXI RANK AI	ST ST	REET AND JOIN CHURCH STREET, TURN
12.8	GLUCKSTADT TO EMONDLO		
	FROM GLUCKSTADT RANK P219 PASS TO JOIN R3- MONDLO TAXI RANK THEN RETURN TO THE SAME		
12.9	GLUCKSTADT TO GERMINSTON.		
	1		

FROM GLUCKSTADT TAXI RANK P219 PASS TO JOIN R34 AND TURN RIGHT TO DUNDEE ROAD BYPASS,RTI TURN LEFT INTO R33 TURN RIGHT TO BLOOD RIVER R34 PAS UTRECHT,TURN RIGHT TO N11,PROCEED TO MAJUBA AND PASS ALONG THE SAME NATIONAL ROAD TO CHARLESTOWN VOLKRUST,TURN RIGHT TO R23 TO PAREKOP,PASS PLAT RAND TO STANDERTON STOP FOR REFRESHMWNTS STAND R23,GRAYLING STAND TO BALFOUR TO HEIDELBURG,TURN RIHGT TO N3 AND TURN LEFT TO M43 BARRY MARIOUS ROAD VOLSLOORUS TAXI RANK TURN TO N3 AND TURN LEFT JOIN M2 TURN TO REFINERY BOARD TURN LEFT TO JACK STREET,TURN RIGHT TO RAILWAY STREET AND TURN LEFT TO GERMISTON TAXI RANK AND RETURN TO GLUCKSTADT TAXI RANK.



LGKZNG13-2017-JUL

**REGION: ALL** 

FROM OGEDLENI ALONG D1719 TO THOLWETHU, STETENA, M'SHAYAZATE, EHKABATINI, JOIN P704 TO P244/1, TURN RIGHT PASS TWASANA HOSPITAL, NHLAZATSHE STORE, TO JOIN R34 AND TURN RIGHT PASS WHITE UMFOLOZI GARAGE, GLUCKSTADT, LENJANE TO JOIN EAST STREET TURN RIGHT 1/4KM, TURN LEFT TO PLAZA TAXI RANK AND RETURN WITH THE SAME ROAD TO OGEDLENI.



LGKZNG13-2017-JUL

**REGION: ALL** 

**Application Number: APP0090125** 

3) Applicant: BH KHOZA **ID NO.** 6104075696082

Association: KLIPRIVER TAXI ASSOCIATION

**ID NO. NOT APPLICABLE** 

Existing Licence Holder: NOT APPLICABLE 5)

7) Type of application: NEW OPERATING LICENCE

Vehicle Type: MINIBUS 9)

11) Region: UTHUKELA

2) Gazette Number: LGKZNG13-2017-JUL

4) **Applicant Address:** P.O BOX 3528 LADTYSMITH KWAZULU-NATAL 3370

**Existing Licence Holder Address:** NOT APPLICABLE

8) Operating Licence Number: LKNKZN019750

1 X 15 (SEATED) + 0 (STANDING) 10)

12.1 28.UMBULWANE TO LADYSMITH / LYELL STREET TAXI RANK

Inbound

From Tsakane Taxi Rank Community Hall, turn right into Tsakane Road turn right into Madiba Road into Cemetry Road, turn left into Illing Road, offload and load and turn into Alfred Street, turn left into Crawshaw Road and turn into Lyll Street Taxi Rank. Alternatively, from Alfred Street turn left into Murchison Street, turn left into King Street turn into Lyell Street Taxi Rank.

Outbound

From Tsakane Taxi Rank Community Hall, turn left into Tsakane Road, turn left into Pieters, turn left into Western gate Industrial Area in Pieters, turn turn left ito Blue Street, turn right into Pieters Taxi Rank. Alternatively, from Pieters Road turn left into P333 Road, turn right into Pieters Indistrial Areas in Pieters, turn left into Blue Street, turn left into Pietrs Taxi Rank.



GAZETTE LGKZNG13-2017-JUL REGION: ALL

#### 12.2

## CONDITIONS/RESTRICTIONS

- 1. Passengers may be picked up and/or set down only at designated Taxi Rank or Taxi Stop, which shall exclude Bus Stops.
- 2. On the inbound trip to Durban, Newcastle, Dundee, Colenso, Greytown no passengers may be picked up enroute from leaving the magisterial of Klipriver until reaching the destination rank.
- 3. On the return trip to KKlipriver, no passengers may be set down until reaching the Magisterial District of Klipriver.
- 4. Entry or ranking on private property is not permitted without permission of the Landlord, a copy of which must be supplied to the Board before issue operating licence.
- 5. Without having entered into an agreement with other operators on a common route, as contemplated by section 88 (2) (B) of Act 22 of 2000, the picking up or setting down of passengers on such route is not permitted. A copy of such agreement must be supplied to the Board.
- At ranks, whether on -street or off-street, only the taxis that can be accommodated in the demarcated area may occupy the rank, excess vehicles must hold elsewhere at designated holding areas.
- 7. Rank permits or letters of authority must be produced in respect of all ranks in municipal arrears, in particular major towns and cities.
- 8. The allocation of any route or portion of a route is subject to the condition that it has been approved and allocated in good faith and that such route will be invalid should it transpire that the route or portion thereof will, or has caused conflict due to it having been approved based on incorrect or false information supplied to the Board or as a result of an error. In such instance the operating licence must be returned to the Board for correction.
- 9. The vehicle must be covered by motor vehicle insurance as well as personal liability insurance.



LGKZNG13-2017-JUL REGION: ALL

1)	Application Number: APP0090127	2)	Gazette Number: LGKZNG13-2017-JUL
3)	Applicant: TR MDLALOSE ID NO. 8207185239087 Association: GLUCKSTADT TAXI OWNERS ASSOCIATION	4)	Applicant Address: PO BOX 46 SWART MFOLOZI KWAZULU -NATAL 3115
5)	Existing Licence Holder: NOT APPLICABLE ID NO. NOT APPLICABLE	6)	Existing Licence Holder Address: NOT APPLICABLE
7)	Type of application: NEW OPERATING LICENCE	8)	Operating Licence Number: NOTAVAILABLE
9)	Vehicle Type: MINIBUS	10)	1 X 15 (SEATED) + 0 (STANDING)
11)	Region: ZULULAND		
12.1	GLUCKSTADT START POINT FROM GLUCKSTADT AI NTABANKULU TO JOIN P219 PASS GLUCKSTADT ST LENJANE AND SHOBA AND PROCEED TO EAST STR TURN LEFT INTO PLAZA TAXI RANK AND RETURN A	ORE '	TO JOIN R34 AND TURN RIGHT TO PASS AND TURN RIGHT INTO CHURCH STREET,
12.2	NHLOPHENI START POINT FROM ENHLOPHENI ARE KWAMLAMBO, ZWELISHA AND WITPOS AND RETUR R34 TO TURN LEFT AND GO STRAIGHT PASS WHITE GLUCKSTADT AND ALIGHT ONLY, AND AT LENJANE AND CHURCH STREET, TURN RIGHT GO 1/4 KM, TUI THE SAME ROAD TO NHLOPHENI.	N TO MFO AND	ENHLOPHENI ROAD, GO STRAIGHT TO JÓIN DLOZI GARAGE, AND PROCEED TO PROCEED STRAIGHT TO JOIN EAST STREET
12.3	SWART MFOLOZI FROM SWART MFOLOZI AND JOIN AND TURN RIGHT AND PROCEED AT LENJANE AND LEFT TO PLAXA TAXI RANK AND RETURN WITH THE	SHOE	BA, ENTER EAST STREET TURN RIGHT 1/4KM,
12.4	MPEMBENI START POINT FROM MPEMBENI INTO P2 RIGHT INTO P220 ROAD, TO MSAGWENI STORE, TU JOIN EAST STREET TURN RIGHT GO 1/4KM, TURN L SAME ROAD TO MPEMBENI.	RN LE	FT TO JOIN R34, PASS LENJANE STORE, TO
12.5	FROM DUVELA ALONG P487 AND PASS WARMBATH AND JOIN R34 AND TURN RIGHT AND PASS LENJAN GO 1/4KM, TURN RIGHT TO PLAZA TAXI RANK AND I	E ANI	O SHOBA TO JOIN EAST STREET TURN RIGHT
12.6	FROM OGEDLENI ALONG D1719 TO THOLWETHU, S' P244/1, TURN RIGHT PASS TWASANA HOSPITAL, NH PASS WHITE UMFOLOZI GARAGE, GLUCKSTADT, LE TURN LEFT TO PLAZA TAXI RANK AND RETURN WIT	ILAZA NJAN	TSHE STORE, TO JOIN R34 AND TURN RIGHT IE TO JOIN EAST STREET TURN RIGHT 1/4KM,
12.7	DLEBE START POINT FROM DLEBE AND JOIN D1718 TURN RIGHT TO PASS THWASANA HOSPITAL, NHLA TURN RIGHT PASS WHITE UMFOLOZI GARAGE, GLU CHURCH STREET TURN RIGHT 1/4KM, TURN LEFT T ROAD TO DLEBE.	ZATS ICKST O PLA	HE STORE AND PROCEED TO JOIN R34 AND FADT, LENJANE TO JOIN EAST STREET TO AZA TAXI RANK AND RETURN WITH THE SAME
12.8	GWEBU START POINT FROM GWEBU ROAD ALONG ALONG D304, D37, D42, P14-4 TO D34-3 TO JOIN EAS RIGHT 1/4 KM, TURN LEFT TO PLAZA TAXI RANK AN	ST ST	REET AND JOIN CHURCH STREET, TURN
12.9	GLUCKSTADT TO EMONDLO . FROM GLUCKSTADT RANK P219 PASS TO JOIN R34 MONDLO TAXI RANK THEN RETURN TO THE SAME F		



**REGION: ALL** 

12.10 GLUCKSTADT TO GERMINSTON.

FROM GLUCKSTADT TAXI RANK P219 PASS TO JOIN R34 AND TURN RIGHT TO DUNDEE ROAD BYPASS,RTI TURN LEFT INTO R33 TURN RIGHT TO BLOOD RIVER R34 PAS UTRECHT,TURN RIGHT TO N11,PROCEED TO MAJUBA AND PASS ALONG THE SAME NATIONAL ROAD TO CHARLESTOWN VOLKRUST,TURN RIGHT TO R23 TO PAREKOP,PASS PLAT RAND TO STANDERTON STOP FOR REFRESHMWNTS STAND R23,GRAYLING STAND TO BALFOUR TO HEIDELBURG,TURN RIHGT TO N3 AND TURN LEFT TO M43 BARRY MARIOUS ROAD VOLSLOORUS TAXI RANK TURN TO N3 AND TURN LEFT JOIN M2 TURN TO REFINERY BOARD TURN LEFT TO JACK STREET,TURN RIGHT TO RAILWAY STREET AND TURN LEFT TO GERMISTON TAXI RANK AND RETURN TO GLUCKSTADT TAXI RANK.



LGKZNG13-2017-JUL REGION: ALL

1)	Application Number: APP0090129	2)	Gazette Number: LGKZNG13-2017-JUL
3)	Applicant: TR MDLALOSE ID NO. 8207185239087 Association: GLUCKSTADT TAXI OWNERS ASSOCIATION	4)	Applicant Address: PO BOX 46 SWART MFOLOZI KWAZULU -NATAL 3115
5)	Existing Licence Holder: NOT APPLICABLE ID NO. NOT APPLICABLE	6)	Existing Licence Holder Address: NOT APPLICABLE
7)	Type of application: NEW OPERATING LICENCE	8)	Operating Licence Number: NOTAVAILABLE
9)	Vehicle Type: MINIBUS	10)	1 X 15 (SEATED) + 0 (STANDING)
11)	Region: ZULULAND		
12.1	GLUCKSTADT START POINT FROM GLUCKSTADT AI NTABANKULU TO JOIN P219 PASS GLUCKSTADT ST LENJANE AND SHOBA AND PROCEED TO EAST STR TURN LEFT INTO PLAZA TAXI RANK AND RETURN A	ORE	TO JOIN R34 AND TURN RIGHT TO PASS AND TURN RIGHT INTO CHURCH STREET,
12.2	NHLOPHENI START POINT FROM ENHLOPHENI ARE KWAMLAMBO, ZWELISHA AND WITPOS AND RETUR R34 TO TURN LEFT AND GO STRAIGHT PASS WHITE GLUCKSTADT AND ALIGHT ONLY, AND AT LENJANE AND CHURCH STREET, TURN RIGHT GO 1/4 KM, TUITHE SAME ROAD TO NHLOPHENI.	N TO E MFC AND	ENHLOPHENI ROAD, GO STRAIGHT TO JÓIN DLOZI GARAGE, AND PROCEED TO PROCEED STRAIGHT TO JOIN EAST STREET
12.3	SWART MFOLOZI FROM SWART MFOLOZI AND JOIN AND TURN RIGHT AND PROCEED AT LENJANE AND LEFT TO PLAXA TAXI RANK AND RETURN WITH THE	SHO	BA, ENTER EAST STREET TURN RIGHT 1/4KM,
12.4	MPEMBENI START POINT FROM MPEMBENI INTO P2 RIGHT INTO P220 ROAD, TO MSAGWENI STORE, TU JOIN EAST STREET TURN RIGHT GO 1/4KM, TURN L SAME ROAD TO MPEMBENI.	RN LE	EFT TO JOIN R34, PASS LENJANE STORE, TO
12.5	FROM DUVELA ALONG P487 AND PASS WARMBATH AND JOIN R34 AND TURN RIGHT AND PASS LENJAN GO 1/4KM, TURN RIGHT TO PLAZA TAXI RANK AND I	E ANI	O SHOBA TO JOIN EAST STREET TURN RIGHT
12.6	FROM OGEDLENI ALONG D1719 TO THOLWETHU, S P244/1, TURN RIGHT PASS TWASANA HOSPITAL, NI- PASS WHITE UMFOLOZI GARAGE, GLUCKSTADT, LE TURN LEFT TO PLAZA TAXI RANK AND RETURN WIT	ILAZA ENJAN	TSHE STORE, TO JOIN R34 AND TURN RIGHT IE TO JOIN EAST STREET TURN RIGHT 1/4KM,
12.7	DLEBE START POINT FROM DLEBE AND JOIN D1718 TURN RIGHT TO PASS THWASANA HOSPITAL, NHLA TURN RIGHT PASS WHITE UMFOLOZI GARAGE, GLU CHURCH STREET TURN RIGHT 1/4KM, TURN LEFT T ROAD TO DLEBE.	ZATS JCKS1	HE STORE AND PROCEED TO JOIN R34 AND FADT, LENJANE TO JOIN EAST STREET TO
12.8	GWEBU START POINT FROM GWEBU ROAD ALONG ALONG D304, D37, D42, P14-4 TO D34-3 TO JOIN EAS RIGHT 1/4 KM, TURN LEFT TO PLAZA TAXI RANK AN	ST ST	REET AND JOIN CHURCH STREET, TURN
12.9	GLUCKSTADT TO EMONDLO . FROM GLUCKSTADT RANK P219 PASS TO JOIN R34 MONDLO TAXI RANK THEN RETURN TO THE SAME F		



REGION: ALL

12.10 GLUCKSTADT TO GERMINSTON.

FROM GLUCKSTADT TAXI RANK P219 PASS TO JOIN R34 AND TURN RIGHT TO DUNDEE ROAD BYPASS,RTI TURN LEFT INTO R33 TURN RIGHT TO BLOOD RIVER R34 PAS UTRECHT,TURN RIGHT TO N11,PROCEED TO MAJUBA AND PASS ALONG THE SAME NATIONAL ROAD TO CHARLESTOWN VOLKRUST,TURN RIGHT TO R23 TO PAREKOP,PASS PLAT RAND TO STANDERTON STOP FOR REFRESHMWNTS STAND R23,GRAYLING STAND TO BALFOUR TO HEIDELBURG,TURN RIHGT TO N3 AND TURN LEFT TO M43 BARRY MARIOUS ROAD VOLSLOORUS TAXI RANK TURN TO N3 AND TURN LEFT JOIN M2 TURN TO REFINERY BOARD TURN LEFT TO JACK STREET,TURN RIGHT TO RAILWAY STREET AND TURN LEFT TO GERMISTON TAXI RANK AND RETURN TO GLUCKSTADT TAXI RANK.



LGKZNG13-2017-JUL REGION: ALL

1) Application Number: APP0090136

 Applicant: MB GCUMISA ID NO. 7210103082085

Association: BHAMSHELA-APPELSBOSCH TAXI

OWNERS ASS.

5) Existing Licence Holder: E GCUMISA

**ID NO.** 6704245726089

2) Gazette Number: LGKZNG13-2017-JUL

4) Applicant Address: PRIVATE BAG 215 OZWATHINI 3242

6) Existing Licence Holder Address:

APPELŠBOSCH HOSPITAL PRIVATE BAG X215 OZWATHINI KWA-ZULU NATAL 3242

Type of application: DECEASED TRANSFER AND NEW 8)
 OPERATING LICENCE

9) Vehicle Type: MINIBUS

8) Operating Licence Number: LKNKZN0111093

**10)** 1 X 15 (SEATED) + 0 (STANDING)

11) Region: UMGUNGUNDLOVU

**12.1** ROUTE 1

BHAMSHELA - PIETERMARITZBURG

INBOUND (FORWARD)

FROM (ORÌGIN):BHAMSHELA (KPX0074)

TO: (DESTINATION): PIETERMARITZ STREET RANK NO.2-PATON TO GINMAN

(KPC0047)

ROUTE: D1620,MR25,P424,MR6,Bhambatha(Greytown),Church,Masukwana

(East), Pietermaritz

OUTBOUND (RETURN)

FROM (ORIGÌN): PIETÉRMARITZ STREET RANK NO.2-PATON TO GINMAN (KPC0047)

TO (DESTINATION): BHAMSHELA (KPX0074)

ROUTE: Pietermaritz, Retief, Church, Bhambatha

(Greytown),MR6,P424,MR25,D1620

**12.2** ROUTE 2.

BHAMSHELA - WARTBURG

INBOUND

FROM (ORIGIN): BHAMSHELA (KPX0074)

TO (DESTINATION): WARTBURG RANK NO.2-OFF ROAD TO MR25 (KPX0053)

ROÙTE: D1620,MŔ25

OUTBOUND

FROM (ORIGIN): WARTBURG RANK NO.2-OFF ROAD TO MR25 (KPX0053)

TO (DESTINATION): BHAMSHELA (KPX0074)

ROÙTE: MR25,D1620

**12.3** ROUTE 3

BHAMSHELA - DALTON

INBOUND

FROM (ORIGIN): BHAMSHELA (KPX0074)

TO(DESTINATION): DALTON RANK NO.2 (KPX0052)

ROUTE:D1620,MR25,P63,P156,P342

OUTBOUND

FROM (ORIGIN): DALTON RANK NO.2 (KPX0052) TO (DESTINATION): BHAMSHELA (KPX0074)

ROUTE:

P342,P156,P63,MR25,D1620



**REGION: ALL** 

**12.4** ROUTE 4.

BHAMSHELA - GREYTOWN

INBOUND

FROM (ORIGIN): BHAMSHELA (KPX0074)

TO (DESTINATION): GREYTOWN

ROÙTE: D1620,MR25,P63,P156,P342,P156,P342,P159,(MR6)

OUTBOUND

FROM (ORIGIN): Greytown TO (DESTINATION): Bhamshela

ROÙTE:(MR6),P159,P342,P156,P63,MR25,D1620

**12.5** ROUTE 5.

BHAMSHELA - TONGAAT

INBOUND

FROM (ORIGIN): BHAMSHELA (KPX0074)

TO (DESTINATION): TONGAAT ROUTE: D1620,MR25,(P2-2)

OUTBOUND

FROM (ORIGIN): TONGAAT

TO (DESTINATION): BHAMSHELA (KPX0074)

ROUTE: (P2-2),MR25,D1620

**12.6** ROUTE 7

BHAMSHELA - DURBAN

INBOUND

FROM (ORIGIN): BHAMSHELA (KPX0074)

TO (DESTINATION): DURBAN

ROÙTE: D1620,MR25,(P2-2,P426,N2)

OUTBOUND

FROM (ORIGIN): DURBAN

TO (DESTINATION): BHAMSHELA (KPX0074)

ROUTE: (N2,P426,P2-2),MR25,D1620

ALTERNÀTE ROUTINGS

NONE

RESTRICTIONS

NONE

SPECIAL CONDITIONS

NONE

DISPUTES AGAINST BHAMSHELA-APPELSBOSH TAXI OWNERS ASSOCIATION

NONE



LGKZNG13-2017-JUL

**REGION: ALL** 

**Application Number: APP0090139** 

3) Applicant: PH NTULI ID NO. 6106050882082

Association: NONGOMA TAXI ASSOCIATION

**Existing Licence Holder:** S MDLETSHE **ID NO**. 6307135373085

Type of application: NORMAL TRANSFER

9) Vehicle Type: MINIBUS

Gazette Number: LGKZNG13-2017-JUL 2)

4) Applicant Address: PO BOX 1279 **NONGOMA** 3950

6) **Existing Licence Holder Address:** P. O. BOX 1851 **NONGOMA** 

3950

**Operating Licence Number:** LGKZN0803000882

1 X 15 (SEATED) + 0 (STANDING) 10)

11) Region: ZULULAND

FROM AN APPROVED NONGOMA TAXI RANK, TURN RIGHT TO NONGOMA MAIN ROAD INTO R66, 12.1 PROCEED ALONG R66 AND PASS ULUNDI AND MELMOTH (NO DROP OR PICK UP WILL BE MADE) PROCEED INTO R34 AND PASS NDUNDULU AND TURN RIGHT INTO R66 AND PASS ESHOWE. FROM ESHOWE TOWN TURN LEFT TO TOTAL GARAGE (WHICH IS REFRESHMENT AREA. NO DROP OR PICK UP WILL BE MADE). PROCEED ALONG R66 AND PASS GINGINDLOVU (NO DROP OR PICK UP WILL BE MADE), AND PROCEED TO DOKODWENI N2 ON-RAMP TURN RIGHT AND JOIN N2 TOLL ROAD. PASS THROUGH UMVOTI PLAZA AND PASS BALLITO AND TURN INTO RIGHT INTO M4 (DROP MAY BE MADE, NO PICKUPS), AND PROCEED ALONG M4 TO DURBAN INTO ORDINANCE ROAD, TURN LEFT INTO SOLDIERS WAY (DROP OFF AT THE KINGS GATE), TURN RIGHT INTO LEOPOLD ROAD REACHING WARWICK AVENUE, TURN RIGHT AND (DROP CAN BE MADE AT MARKET, NO PICK-UPS. PROCEED TO ALBERT ROAD AND TURN RIGHT TO UMNGENI ROAD, AND EXIT LEFT TO OSBORNE STREET AT THE APPROVED TAXI RANK. OFF LOAD, LOAD AND RETURN ALONG THE FORWARD ROUTE IN REVERSE.

#### ALTERANTIVE ROUTE

FROM APPROVED TAXI RANK IN NONGOMA FOLLOW ROUTE AS PER NO.1 ABOVE UP TO BALLITO, PROCEED ALONG N2 TOLL ROAD THROUGH UMVOTI PLAZA AND EXIT TO R102 AT THE GATEWAY MALL TO UMNGENI ROAD, TURN LEFT AND DROP OFF AT THE DURBAN STATION, PROCEED TO LEOPOLD ROAD AND DROP OFF AT KING'S GATE AND PROCEED ALONG AS DETAILED ABOVE.

#### ALTERNATIVE ROUTE

FROM APPROVED TAXI RANK IN NONGOMA, PROCEED TO N2 TOLL ROAD, EXITING LEFT INTO N3. PROCEED ALONG N3, EXIT TO M13. DROP-OFF AT ENGEN GARAGE, CROSS OVER TO WARWICK AVENUE, INTO ALICE ROAD (DROP WILL BE MADE AT GREY STREET), PROCEED TO AN APPROVED RANK AT OSBORNE STREET AND RETURN ALONG ROUTE NUMBER 1 ABOVE

- 12.2 FROM NONGOMA TAXI RANK, TURN LEFT INTO R618, PROCEED ALONG R618 TO NGOME (DROP ONLY), AND TURN LEFT INTO R69, AND CROSS OVER TO R33 ALONG VRYHEID. PROCEED ALONG R33 AND BLOOD RIVIER T-JUNCTION TURN RIGHT INTO R34 PROCEED ALONG R34 TO UTRECHT (DROP CAN BE MADE ONLY). PROCEED ALONG R34 AND PASS OSIZWENI AND MADADENI (NO DROP ONLY) AND PROCEED TO NEWCASTLE, INTO NEWCASTLE TAXI RANK. OFF LOAD, LOAD AND RETURN ALONG THE FORWARD ROUTE IN REVERSE.
- 12.3 FROM NONGOMA TAXI RANK, TURN LEFT INTO R618, PROCEED ALONG R618 TO NGOME (DROP CAN BE MADE ONLY). PROCEED ALONG R618 AND TURN LEFT INTO R69. PROCEED ALONG TO VRYHEID TAXI RANK. OFFLOAD, LOAD AND RETURN ALONG FORWARD ROUTE IN REVERSE
- 12.4 FROM NONGOMA TAXI RANK, TURN RIGHT INTO R66, PROCEED ALONG R66 AND PASS MAHLANGASI (DROP CAN BE MADE), AND PROCEED TO MAGUDU ALONG R66, AT THE T JUNCTION TURN LEFT ALONG N2 ROAD, ENTERING TOWN, AND TURN RIGHT TO THE APPROVED TAXI RANK IN PONGOLA. OFF-LOAD, LOAD AND RETURN ALONG FORWARD ROUTE IN REVERSE.
- 12.5 FROM NONGOMA TAXI RANK, TURN LEFT TO MAIN ROAD AND PROCEED TO THE JUNCTION AND TAKE RIGHT ALONG R618 AT SIPHAMBANWENI, TURN LEFT ALONG P234, AND PASS EKUTHOKOZENI (PICK-UPS IS MADE SUBJECT TO CONDITION 5 BELOW), PROCEED ALONG P234 TO N2 AND CROSS OVER TO N2 TO MKHUZE MAIN ROAD AND TURN LEFT TO APPROVED TAXI RANK AT MKHUZE. OFFLOAD AND LOAD RETURN ALONG THE FORWARD ROUTE IN REVERSE.



LGKZNG13-2017-JUL

Province of KwaZulu-Natal REGION: ALL

FROM NONGOMA TAXI RANK TURN LEFT TO THE MAIN ROAD AT THE JUNCTION TURN RIGHT ALONG R618, AND PASS ALONG BUXEDEN AND HLABISA (NO PICK AND DROP MADE), PROCEED TO MATUBATUBA, AT THE N2 JUNCTION, TURN RIGHT INTO N2 AND PROCEED TO RICHARDS BAY (DROP IS MADE, NO PICKUPS). PROCEED ALONG R34 TO EMPANGENI AND DROP OFF ONLY PASSENGERS AT 'B' RANK AND PROCEED TO 'A' RANK. OFF-LOAD, LOAD AND RETURN ALONG THE FORWARD ROUTE IN REVERSE

#### ALTERNATIVE ROUTE

12.6

FROM NONGOMA TAXI RANK, TURN RIGHT ALONG R66 AND PASS ULUNDI (NO PICK OR DROP) AND PROCEED TO MELMOTH ALONG R66 AND DROP WILL BE MADE ONLY. PROCEED ALONG R34 TO NDUNDULU (DROP ONLY), AND PROCEED ALONG R34 TO EMPANGENI. OFFLOAD AND LOAD AT EMPANGENI 'A' RANK AND RETURN ALONG THE FORWARD ROUTE IN REVERSE.

- 12.7 FROM NONGOMA APPROVED TAXI RANK, TURN LEFT AT JUNCTION, TURN RIGHT INTO R618, PROCEED ALONG R618 INTO R69. PROCEED ALONG R69 AND PASS VRYHEID AND CROSS OVER INTO R33; AT BLOOD RIVIER T JUNCTION TURN RIGHT INTO R34, AND PASS UTRECHT AND NEWCASTLE (NO PICK UP OR DROP WILL BE MADE). AT NEWCASTLE TURN RIGHT INTO N11. PROCEED ALONG N11 TO VOLKRUST (REFRESHMENT POINT) (NO PICK UP PICK), TURN LEFT INTO R23 AND PROCEED TO STANDERTON, HEIDELBERG AND BALFOUR (DROP CAN BE MADE, NO PICKS UPS), AND PROCEED INTO N3 SUBWAY AND TURN RIGHT INTO N3. PROCEED ALONG N3 TO JOHANNESBURG, AND PASS BOKSBURG, VOSLOORUS (NO PICK OR DROP) AND TURN LEFT INTO M2. PROCEED ALONG M2 AND TURN LEFT INTO RISSIK STREET, INTO WOLMARANS STREET, TURN RIGHT INTO WANDERERS STREET AND TURN LEFT INTO AN APPROVED TAXI RANK. OFFLOAD AND LOAD AND RETURN ALONG THE FORWARD ROUTE IN REVERSE.
- 12.8 FROM APPROVED TAXI RANK IN NONGOMA, TURN RIGHT INTO R66, PROCEED ALONG R66 AND PASS HOLINYOKA (DROPPING ONLY), TURN LEFT TO L428 TO EZIMPISINI AREA (DROPPING ONLY) AND RETURN TO R66, PROCEEDING ALONG R66 TO DENGE AREA (DROP ONLY), TURN RIGHT INTO D1819 TO KWA-MINYA AREA, INTO R618, TURN RIGHT TO NONGOMA TOWN 2 INTO R66 AND PROCEED TO KWA-GOMONDO AREA, TURN LEFT ALONG D1818 AND PROCEED TO KWAMPUNZA AREA AND RETURN TO R66. PROCEED ALONG R66 TO ESIGANGENI AREA AND TURN RIGHT INTO D1821 TO PHANGODE AND RETURN TO R66. PROCEED ALONG R66 TO MFEMFENI AREA, TURN LEFT INTO P703 TO MATHENI AREA AND UKHUKHO AND RETURN TO R66. PROCEED ALONG R66 TO KWA-MUSI AREA AND TO MFOLOZI APPROVED TAXI RANK AND RETURN ALONG THE FORWARD ROUTE IN REVERSE.
- 12.9 FROM APPROVE TAXI RANK IN NONGOMA, TURN LEFT INTO MAIN ROAD, INTO ESIKHALENI AREAS TURN LEFT INTO D1810 TO MAPHOPHOMA. TURN LEFT INTO D1855 TO EKUVUKENI AREA AND RETURN BACK INTO D1810. PROCEED ALONG D1810 AND TURN RIGHT INTO D1853 TO SHELEZA AND PASS MPUMALANGA AREA AND RETURN BACK INTO D1810. PROCEED ALONG D1810 AND TURN LEFT INTO D1903 TO DABHAZI AREA AND RETURN BACK INTO D1810. PROCEED ALONG D1810 AND PASS HLAMBANYATHI AREA, INTO R618 AND PASS HLABISA AND PROCEED TO MAPHOPHOMA APPROVED TAXI RANK. OFFLOAD, LOAD AND RETURN ALONG THE FORWARD ROUTE IN REVERSE.
- 12.10 FROM APPROVED TAXI RANK IN NONGOMA, INTO R618, AT ESIPHAMBANWENI TURN RIGHT INTO D1801 TO ESIKHOKHWANENI, TURN RIGHT INTO R618. AT ODUSHWINI AREA TURN RIGHT INTO D1856 TO ESIDINSINI AND PASS NJAMPELA AREA INTO D1810, TURN RIGHT INTO R66 INTO NONGOMA MAIN ROAD.

#### ALTERNATIVE ROUTE

FROM APPROVED TAXI RANK IN NONGOMA UP TO R618 PROCEED TO DUSHWINI, TURN LEFT INTO D1857 TO DONGOTHULI AREA, AND RETURN BACK TO R618 AND PROCEED TO ESINKONKONKO AREA, TURN LEFT INTO D2032 TO MTHWADLANA AREA AND RETURN BACK INTO R618 TO BUXEDEN TAXI RANK. OFFLOAD, LOAD AND RETURN ALONG THE FORWARD ROUTE IN REVERSE.

12.11 11. FROM NONGOMA TO USUTHU.

FROM APPROVED TAXI RANK IN NONGOMA TURN LEFT INTO R66, AT ESIGANGENI AREA TURN RIGHT TO D1821 TO PHANGODE, TURN RIGHT INTO D1820 TO USUTHU APPROVED TAXI RANK. OFFLOAD, LOAD AND RETURN ALONG THE FORWARD ROUTE IN REVERSE.

9)



**GAZETTE** 

**REGION: ALL** 

LGKZNG13-2017-JUL

1) Application Number: APP0090140

3) Applicant: SW ZUNGU ID NO. 8602215441085

Association: MLABA & MKHIZWANE TAXI

**ASSOCIATION** 

5) Existing Licence Holder: TS WANDA

**ID NO.** 5409085755088

2) Gazette Number: LGKZNG13-2017-JUL

4) Applicant Address: P O BOX 3237 CATO RIDGE KWAZULU NATAL 3680

6) Existing Licence Holder Address:

18 LANARK CRESCENT NEW GERMANY KWAZULU-NATAL

3610

Type of application: NORMAL TRANSFER 8) Operating Licence Number:

LGKZN1503001272

Vehicle Type: MINIBUS 10) 1 X 15 (SEATED) + 0 (STANDING)

11) Region: DURBAN WEST

12.1 NO 9 TAXI RANK TO PINETOWN.

FROM TAXI RANK ON D1002, TURN RIGHT D1002 BECOMING D1004, TURN LEFT R103 PASS BOTHAS HILL, HILLCREST, TURN LEFT M13, PASS GILLITS, MAYTIME STORES, FIELDS HILL, TURN LEFT OLD MAIN ROAD, TURN RIGHT ANDERSON ROAD, TURN LEFT STANFIELD LANE TURN HILL STREET TAXI RANK AND RETURN TO NO. 9 ON THE SAME ROUTE.

12.2 FROM TAXI RANK ON D1002, TURN LEFT D1002, TURN LEFT P423, TURN LEFT EDDY HAGEN DRIVE, TURN AROUND AT CATO RIDGE ABATTOIR, PROCEED ON EDDY HAGEN DRIVE, TURN LEFT P1-3 TURN RIGHT P245, TURN RIGHT P385, TURN LEFT N3, TURN LEFT OLD MAIN ROAD, TURN RIGHT ANDERSON ROAD, TURN LEFT STANFIELD LANE, TURN RIGHT HILL STREET TAXI RANK AND RETURN TO NO. 9 ON THE SAME ROUTE.

2)

4)



**GAZETTE** 

LGKZNG13-2017-JUL **REGION: ALL** 

Gazette Number: LGKZNG13-2017-JUL

**Existing Licence Holder Address:** 

Applicant Address:

P O BOX 44075

P.O BOX 41850

KWAZULU NATAL

**BLUFF** 

4036

Application Number: APP0090147

3) Applicant: SN DLAMINI ID NO. 8304295613085

Association: ZAKHELE TAXI OWNERS ASSOCIATION

Existing Licence Holder: BHEKIBANDLA MNUKWA

DI AMINI

ID NO. 5010295578086

**UMZINTO** 4200

Type of application: NORMAL TRANSFER **Operating Licence Number:** 8) LGKZN1003000599

Vehicle Type: MINIBUS 10) 1 X 15 (SEATED) + 0 (STANDING)

11) Region: UGU-OGWINI

FROM APPROVED TAXI RANK AT KENTERTO ALONG D595, INTO P729, PASSING THROUGH 12.1 BHOBHOBAO, MPONDO AND SIJAHILI, INTO AND ALONG R612 TO UMZINTO TAXI RANK.

FROM UMZINTO TAXI RANK RETURN TO R612, RIGHT INTO R612, AND RETURN TO KENTERTON TAXI RANK ALONG THE FORWARD ROUTE IN REVERSE

FROM APPROVED TAXI RANK IN KENTERTON D971, RIGHT INTO R612 TO UMZINTO TAXI RANK AND RETURN ALONG THE FORWARD, ROUTE IN REVERSE

FROM APPROVED TAXI RANK AT KENTERTON ALONG D691, INTO R612 TO UMZINTO TAXI RANK AND RETURN ALONG THE, FORWARD ROUTE IN REVERSE

FROM APPROVED TAXI RANK AT KENTERTON ALONG D307, INTO R612 TO UMZINTO TAXI RANK AND RETURN ALONG THE, FORWARD ROUTE IN REVERSE

- 12.2 FROM APPROVED TAXI RANK IN KENTERTON, RIGHT INTO AND ALONG R612, TO HIGHFLATS TAXI RANK AND RETURN ALONG THE FORWARD ROUTE IN REVERSE
- FROM APPROVED TAXI RANK AT KENTERTON ALONG D180, PASS THROUGH MBIYANE, KWAMVUMBU 12.3 AND KWA MHLONGO, TURN INTO D336, PASS THROUGH ENDLINI EBOVU AND ETIYENI (PICK UP AND SETTING DOWN IS SUBJECT TO CONDITION 5), PROCEED ALONG D336, TURN LEFT INTO R612, PROCEED TO IFAFA GATEAPPROVED TAXI RANK, OFF LOAD, LOAD, AND RETURN ALONG THE FORWARD ROUTE IN REVERSE
- 12.4 KENTERTON - DURBAN.

2. FROM APPROVED TAXI RANK AT KENTERTON ALONG ANY OF THE ROUTES IN 1 UP TO THE R612 TO UMZINTO TAXI RANK (DROPPING OFF ONLY) AND RETURN TO R612, LEFT INTO THE R102 AND PROCEED TO THE GJ CROOKS HOSPITAL AT SCOTTSBURGH (DROPPING OFF ONLY), PROCEED ALONG R102, LEFT INTO D188, RIGHT INTO N2 AND PROCEED DIRECT TO DURBAN, ALONG THE N2, WHICH BECOMES THE N4 FREEWAY, LEFT INTO MOORE ROAD, RIGHT INTO WARWICK AVENUE AND PROCEED TO RANK 292/4 OFF WARWICK AVENUE AND RETURN ALONG WARWICK AVENUE, RIGHT INTO ALICE STREET, RIGHT INTO MARKET STREET, PROCEED DIRECT INTO THE M4, RETURN ALONG THE FORWARD ROUTE IN REVERSE.

9)



**GAZETTE** 

LGKZNG13-2017-JUL **REGION: ALL** 

**Application Number: APP0090150** 

3) Applicant: BV LANGA ID NO. 6707075565089

Association: GRANGE AND WESTGATE TAXI

ASSOCIATION

Existing Licence Holder: NOT APPLICABLE

**ID NO. NOT APPLICABLE** 

6) **Existing Licence Holder Address:** 

Gazette Number: LGKZNG13-2017-JUL

**Operating Licence Number: NOTAVAILABLE** 

NOT APPLICABLE

**Applicant Address:** 

5 HATTING ROAD

WESTGATE

3200

Type of application: NEW OPERATING LICENCE

Vehicle Type: MINIBUS **10)** 1 X 14 (SEATED) + 0 (STANDING)

8)

2)

4)

11) Region: UMGUNGUNDLOVU

FROM GRANGE TERMINUS OFF WHITE AND TURNBULL ROAD INTO WHITE ROAD, RIGHT INTO JORDAN 12.1 ROAD, RIGHT INTO CORBETT, LEFT INTO JEFFRIES ROAD, LEFT INTO WHITE ROAD, RIGHT INTO TRELAWNEY ROAD, LEFT INTO RICHMOND ROAD, INTO ALEXANDRA ROAD, LEFT INTO COLLEGE ROAD, INTO WEST STREET, RIGHT INTO LONGMARKET STREET, LEFT INTO RETIEF STREET, LEFT INTO CHURCH STREET, LEFT INTO OLD MARKET STREET TO CITY TERMINUS.

FROM CITY TERMINUS INTO CEMMERICIAL ROAD, RIGHT INTO LOOP STREET, LEFT INTO WEST STREET, INTO COLLEGE, RIGHT INTO ALEXANDRA ROAD, INTO RICHMOND ROAD, RIGHT INTO TRELAWNEY ROAD, RIGHT INTO WHITE ROAD TO GRANGE TERMINUS

12.2 FROM TERMINUS AT NEW PRISON PMB INTO EUGENE MARAIS ROAD, LEFT INTO ROY CAMPBELL DR, LEFT INTO LANGENHOVEN ROAD, RIGHT INTO ARUM ROAD, RIGHT INTO ROY CAMPBELL DR, RIGHT INTO EUGENE MARAIS ROAD, RIGHT INTO SHERWOOD ROAD, RIGHT INTO DEVONSHIRE ROAD, LEFT INTO EDENDALE ROAD, RIGHT INTO LONGMARKET STREET, LEFT INTO RETIEF STREET, LEFT INTO CHURCH STREET, LEFT INTO OLD MARKET TO CITY TERMINUS.

FROM CITY TERMINUS INTO COMMERCIAL ROAD, RIGHT INTO LOOP STREET, LEFT INTO EDENDALE ROAD, RIGHT INTO DEVONSHIRE, INTO EUGENE MARAIS TO TERMINUS AT NEW PRISON PMB.

12.3 FROM GRANGE TERMINUS AT WHITE ROAD / TURNBULL ROAD, INTO WHITE ROAD, LEFT INTO HARTFORD ROAD, RIGHT INTO SLANGSPRUIT ROAD, INTO PENTRITCH ROAD, LEFT INTO CAMPS DRIFT ROAD, LEFT INTO BARNSLEY RETURN TO CAMPS DRIFT, RIGHT INTO EDENDALE ROAD, RIGHT INTO LONGMARKET STREET, LEFT TO RETIEF STREET, LEFT INTO PIETERMARITZ STREET, LEFT INTO BOSHOFF STREET, RIGHT INTO CHURCH STREET, LEFT INTO OLD MARKET ROAD TO CITY TERMINUS.

FROM CITY TERMINUS INTO COMMERCIAL ROAD, RIGHT INTO LOOP STREET, LEFT INTO EDENDALE, LEFT INTO CAMPS DRIFT ROAD, RIGHT INTO BARNSLEY ROAD, RETURN TO CAMPS DRIFT ROAD, RIGHT INTO PENTRITCH ROAD INTO SLANGSPRUIT, LEFT INTO HARTFORD, RIGHT INTO WHITE ROAD TO TERMINUS AT WHITE / TURNBULL ROAD.

TO WHITE ROAD, LEFT INTO HARTFORD ROAD, RIGHT INTO SLANGSPRUIT ROAD, INTO PENTRITCH ROAD, LEFT INTO CAMPS DRIFT ROAD, LEFT INTO BARNSLEY RETURN TO CAMPS DRIFT, RIGHT INTO EDENDALE ROAD, RIGHT INTO LONGMARKET STREET, LEFT TO RITIEF STREET, LEFT INTO PIETERMARITZ STREET. LEFT INTO BOSHOFF STREET. RIGHT INTO CHURCH STREET. LEFT INTO OLD MARKET ROAD TO CITY TERMINUS.

FROM CITY TERMINUS INTO COMMERCIAL ROAD, RIGHT INTO LOOP STREET, LEFT INTO EDENDALE, LEFT INTO CAMPS DRIFT ROAD, RIGHT INTO BARNSLEY ROAD, RETURN TO CAMPS DRIFT ROAD, RIGHT INTO PENTRITCH ROAD INTO SLANGSPRUIT, LEFT INTO HARTFORD, RIGHT INTO WHITE ROAD TO TERMINUS AT WHITE / TURNBULL ROAD.



**REGION: ALL** 

#### 12.4 5. SLANGSPRUIT TO CITY TERMINUS (PMB).

INBOUND ROUTE:FROM SLANGSPRUIT TERMINUS AT MATHUNGA ROAD, INTO SLANGSPRUIT ROAD, INTO BAKEWELL ROAD, LEFT INTO TURNBULL ROAD, INTO WHITE ROAD, TO GRANGE SCHOOL, RETURN TO TURNBULL ROAD, RIGHT INTO BAKEWELL ROAD, RIGHT INTO SLANGSPRUIT ROAD, INTO PENTRICH ROAD LEFT INTO CAMPS DRIFT ROAD, RIGHT INTO EDENDALE, RIGHT INTO LONGMARKET STREET, LEFT INTO RETIEF STREET, LEFT INTO CHURCH STREET, LEFT INTO OLD MARKET ROAD TO CITY TERMINUS.

OUTBOUND ROUTE: FROM CITY TERMINUS INTO COMMERCIAL ROAD, RIGHT INTO LOOP STREET, LEFT INTO EDENDALE ROAD, LEFT INTO CAMPS DRIFT ROAD, RIGHT INTO PENTRICH ROAD, INTO SLANGSPRUIT ROAD, LEFT INTO BAKEWELL, INTO TURNBULL ROAD, INTO WHITE ROAD, TO GRANGE SCHOOL RETURN TO TURNBULL ROAD, INTO BAKEWELL INTO SLANGSPRUIT ROAD TO TERMINUS AT MATHUNGA ROAD.

## 12.5 6. RICHMOND CREST TO CITY TERMINUS (PMB).

INBOUND ROUTE: FROM SOUTHGATE SHOPPING CENTRE / RICHMOND ROAD, INTO ALEXANDRA ROAD, LEFT INTO COLLEGE ROAD, INTO WEST STREET, RIGHT INTO LONGMARKET STREET, LEFT AT RETIEF STREET, LEFT INTO CHURCH STREET, LEFT INTO OLD MARKET ROAD TO CITY TERMINUS.

OUTBOUND ROUTE: FROM CITY TERMINUS INTO COMMERCIAL ROAD, RIGHT INTO LOOP STREET LEFT INTO WEST STREET, INTO COLLEGE ROAD, RIGHT INTO ALEXANDRA ROAD, INTO RICHMOND ROAD TO CORNER MURRAY ROAD AND RETURN TO SOUTHGATE SHOPPING CENTRE / RICHMOND ROAD TERMINUS.

## 12.6 NAPIERVILLE TO CITY TERMINUS (VIA MAYOR'S WALK).

INBOUND ROUTE: FROM TERMINUS AT NEW PRISON PMB INTO EUGENE MARAIS ROAD, LEFT INTO ROY CAMPBELL DR, LEFT INTO LANGENHOVEN ROAD, RIGHT INTO ARUM ROAD LEFT INTO ROY CAMPBELL DR, LEFT INTO NEVILLE ROAD, RIGHT INTO NIENABER ROAD, LEFT INTO NEVILLE ROAD, LEFT INTO GARDENS ROAD, RIGHT INTO BEVERLEY ROAD, RIGHT INTO LAFFAN ROAD, LEFT INTO NEVILLE ROAD, RIGHT INTO MAYOR'S WALK, INTO BERG STREET, RIGHT INTO RETIEF STREET, RIGHT INTO PIETERMARITZ STREET, LEFT INTO BOSHOFF, RIGHT INTO CHURCH STREET, LEFT INTO MARKET TO CITY TERMINUS.

## OUTBOUND ROUTE:

FROM CITY TERMINUS INTO COMMERCIAL ROAD, RIGHT INTO LOOP STREET LEFT INTO EDENDALE ROAD, RIGHT INTO DEVONSHIRE ROAD, INTO EUGENE MARAIS ROAD TO TERMINUS AT NEW PRISON PMB.



GAZETTE
LGKZNG13-2017-JUL
REGION: ALL

#### 12.7 7. FRANCE/NANAZANE/MPUMELELO.

INBOUND: FROM GRANGE TERMINUS-OFF WHITE TURNBULL (KPR0160) TO CITY TERMINAL-TAXI SERVICE (KPC0003).

ROUTE: WHITE, TURNBULL, BAKEWELL, SIKHUMBUSO NGWENYA (SLANGSPRUIT), UNNAMED ROAD (NANAZANE AREA), CORBETT, JORDAAN, UNNAMED (MPUMELELO AREA), ROUTE 9CREGGIE HADEBE (RICHMOND) FOXHILL, RETURN REGGIE HADEBE(RICHMOND), ALEXANDRA, COLLEGE, WEST, LANGALIBALELE (LONGMARKET) RETIEF, PIETERMARITZ, BOSHOFF, CHURCH, OLD MARKET.

OUTBOUND: FROM:CITY TERMINAL-BUS TAXI SERVICE (KPC0003) TO GRANGE TERMINUS-OFF WHITE TURNBULL (KPR0160)

ROOUTE: CHIEF ALBERT LUTHULI(COMMERCIAL), JABU NDLOVU(LOOP), WEST, COLLEGE, ALEXANDRA, REGGIE HADEBE(RICHMOND), FOXHILL, RETURN REGGIE HADEBE (RICHMOND), ROUTE9C, UNNAMED ROADS (FRANCE AREA) ROUTE9C ROUTE 7RETURN ROUTE 9C, UNNAMDE ROAD (MPUMELELO AREA) SIKHUMBUZONGWENYA (SLANGSPRUIT, BAKEWELL, TURNBULL WHITE.

#### ALTERNATE ROUTINGS.

#### INBOUND

A: WHITE, TURNBULL, BAKEWELL, SIKHUMBUZO NGWENYA(SIKHUMBUZO NGWENYA (SLANGSPRUIT), UNNAMED ROAD (NANAZANE AREA), CORBETT, JORDAAN, UNNAMED ROADS (MPUMELELO AREA, ROUTE 9C, ROUTE 7 RETURN ROUTE 9C, UNNAMED ROADS(FRANCE AREA), ROUTE 9C REGGIE HADEBE(RICHMOND)FOXHILL, RETURN REGGIE HADEBE(RICHMOND) ALEXANDRA, ALAN PATON (DURBAN), LANGALIBALELE(LONGMARKET) RETIEF, PIETERMARITZ, BOSHOFF, CHURCH, OLD MARKET.

#### OUTBOUND:

A: CHIEF ALBERT LUTHULI(COMMERCIAL), ALAN PATON (DURBAN) ALEXANDRA, REGGIE HADEBE (RICHMOND), FOXHILL, RETURN REGGIE HADEBE (RICHMOND), ROUTE 9C, UNNAMED ROADS (FRANCE AREA) ROUTE 9C, ROUTE 7, RETURNROUTE 9C, UNNAMED ROADS (MPUMELELO AREA), SIKHUMBUZO NGWENYA (SLANGSPRUIT) BAKEWELL, TURNBULL, WHITE.

# RESTRICTIONS

NONE.

SPECIAL CONDITIONS

NONE

DISPUTES AGAINST GRANGE &WESTGATE TAXI ASSOCIATION

NONE.



LGKZNG13-2017-JUL

**REGION: ALL** 

Application Number: APP0090152

3) Applicant: MST KUBEKA ID NO. 8208095659083

**Association:** KLIPRIVER TAXI ASSOCIATION

5) Existing Licence Holder: MB MAKHATHINI

**ID NO.** 6402095780088

6) Existing Licence Holder Address:

Gazette Number: LGKZNG13-2017-JUL

A 198 EZAKHENI EZAKHENI KWAZULU-NATAL KWA-ZULU NATAL

Applicant Address:

P.O BOX 2006

EZAKHENI 3381

3373

2)

4)

7) Type of application: NORMAL TRANSFER 8) Operating Licence Number: LKNKZN0118885

9) Vehicle Type: NOT AVAILABLE 10) 1 X 15 (SEATED) + 0 (STANDING)

11) Region: UTHUKELA

12.1 CHARTER SERVICE:

FROM KLIPRIVER TAXI RANK TO POINTS WITHIN THE PROVINCE OF KWAZULU-NATAL ONLY. NO

PICKING UP OR SETTING DOWN OF PASSENGERS EN ROUTE.

12.2

#### CONDITIONS/RESTRICTIONS

- 1. Passengers may be picked up and/or set down only at designated Taxi Rank or Taxi Stop, which shall exclude Bus Stops.
- 2. On the inbound trip to Durban, Newcastle, Dundee, Colenso, Greytown no passengers may be picked up enroute from leaving the magisterial of Klipriver until reaching the destination rank.
- 3. On the return trip to KKlipriver, no passengers may be set down until reaching the Magisterial District of Klipriver.
- 4. Entry or ranking on private property is not permitted without permission of the Landlord, a copy of which must be supplied to the Board before issue operating licence.
- 5. Without having entered into an agreement with other operators on a common route, as contemplated by section 88 (2) (B) of Act 22 of 2000, the picking up or setting down of passengers on such route is not permitted. A copy of such agreement must be supplied to the Board.
- 6. At ranks, whether on -street or off-street, only the taxis that can be accommodated in the demarcated area may occupy the rank, excess vehicles must hold elsewhere at designated holding areas.
- 7. Rank permits or letters of authority must be produced in respect of all ranks in municipal arrears, in particular major towns and cities.
- 8. The allocation of any route or portion of a route is subject to the condition that it has been approved and allocated in good faith and that such route will be invalid should it transpire that the route or portion thereof will, or has caused conflict due to it having been approved based on incorrect or false information supplied to the Board or as a result of an error. In such instance the operating licence must be returned to the Board for correction.
- 9. The vehicle must be covered by motor vehicle insurance as well as personal liability insurance.



GAZETTE LGKZNG13-2017-JUL REGION: ALL

#### 12.3 35. EZAKHENI TO LADYSMITH/LYELL STREET TAXI RANK

## ROUTE ONE;

A'INBOUND: From Ezakheni Taxi Rank at Shaka Street, along Shaka Street turn into P325 load and offload, along P325 turn left into Helpmekaar Road load and offload into Danskraal load and offload, along Helpmekaar Road turn left into Newcastle Road, turn left into Thompson Road into Illing Road load and offload along Illing Road turn right into Alfred Street turn left into Crawshaw Road into Lyeel Street, turnright into Lyell Street Taxi Rank. Or proceed along Alfred Street, turn left into Murchison Street offload along Murchison turn left into King Street turn left into Lyell Street and turn right into Lyell Street Taxi Rank.

'BOUTBOUND; From Lyell Street Taxi rank turn left into Queen Street,turn right into Lyell Street along Lyeel Street into Crashshaw Road along Crawshaw Road into Newcastle Road along Newcastle Road turn right into Helpmekaar Road along Helpmekaar Road turn right into P323 Road along P325 Road turn right into Shaka Street in Ezakheni Taxi Rank.

**ROUTE TWO** 

'A INBOUND : From Ezakheni D Section bus terminus Stimela Road along Stimela Road turn left into P333 turn left into Ezakheni Industrial Area(Pieters)

'Boutbound: Use the same route as per forward route.



REGION: ALL

	Province of KwaZulu-Natal		REGION: ALL
1)	Application Number: APP0090156	2)	Gazette Number: LGKZNG13-2017-JUL
3)	Applicant: ME MKHWANAZI ID NO. 6605275367084 Association: MTUBATUBA TAXI OWNERS L&L DISTANCE ASS.	4)	Applicant Address: PO BOX 3301 MTUBATUBA KZN KWA-ZULU NATAL 3935
5)	Existing Licence Holder: NOT APPLICABLE ID NO. NOT APPLICABLE	6)	Existing Licence Holder Address: NOT APPLICABLE
7)	Type of application: INCREASE IN CARRYING CAPACITY AND COV	8)	Operating Licence Number: LKNKZN0143391
9)	Vehicle Type: MINIBUS	10)	1 X 20 (SEATED) + 0 (STANDING)
11)	Region: UMKHANYAKUDE		
12.1	From Approved Taxi RaNK in Mtubatuba, turn left or Road, join N2, turn left and proceed straight, turn rig Turner Road, straight to B-Rank return back on Turn	ht to join F	Road R102, proceed straight to Empangeni, take
12.2	4. TO RICHARDSBAY From Approved Taxi Rank in Mtubatuba, turn left Inyathi Road, left on Riverview Road, turn right on P237 Road, join N2, turn left, proceed straight, turn right on D249, straight to Enseleni, drop and proceed on Road P517, cross N2, join P231, straight to Richardsbay and return		
12.3	5. TO HLABISA From Approved Taxi Rank in Mtubatuba to Approved Taxi Rank in Hlabisa, from Mtuba join Taxi Rank, go straight, join JohnRoss Highway, turn left join Road P237, turn right, join Road P235-1, proceed straight to Hlabisa and return		
12.4	11. FROM TAXI RANK IN RIVERVIEW TO MTUBATUBA TAXI RANK From Approved Taxi Rank in Riverview to Approved Taxi Rank in Mtubatuba, proceed on Riverview Road, pass Mtubatuba Primary School, direct to Mtubatuba Taxi Rank and return		
12.5	From Approved Taxi Rank in Mtubatuba to Approve- Rank, turn left on Inyathi Road, turn left on Riverviev	d Taxi Ran v Road, th	ık in KwaMsane Township from Mtubatuba Taxi



**REGION: ALL** 

12.6

#### 1. TO DURBAN

From Approved Taxi Rank in Mtubatuba, turn left on Inyathi Road, left on Riverview Road, turn right on P237 Road, join N2 Road, turn left, straight Empangeni, turn right to Road R102, pass Empangeni, Stanger, Tongaat, Verulam (dropping off passengers can only be done) than join M41 Road, pass Gateway and join M4, proceed straight to Durban, turn right on Argyle Street, turn left on Umngeni Road, proceed to Leopard Road, turn right to Alice Street straight to Umngeni, turn left, proceed to Umngeni Road, straight to Durban Station and return no immediate passengers between the two points

Restriction - no picking up along the Route

ALTERNATIVE ROUTE

From Approved Taxi Rank in Mtubatuba, turn left in Inyathi Road, turn left on Riverview Road, turn right on P237 Road, join N2, proceed straight on Freeway, pass Mthunzini Tollgate, Mvoti Plaza, turn left on M4 Road, pass Ballito, Mhlanga, Lalucia, straight to Durban, join Argyle Street, turn left Umngeni Road, proceed Leopard Road, turn right proceed to Warwick Avenue, turn right Alice Street, straight to uMngeni Road, turn left, proceed on uMngeni Road, straight to Durban Station and return

ALTERNATIVE ROUTE

From Approved Taxi Rank in Mtubatuba, turn left on Inyathi Road, turn left on Riverview, turn right on P237 Road, join N2, turn left, proceed straight pass Mthunzini tollgate, uMvoti Plaza, Tongathi Tollgate proceed straight, turn left on Road R102, proceed straight and join uMngeni Road, turn left proceed and uMngeni Road, straight to Durban Station and return



**REGION: ALL** 

LGKZNG13-2017-JUL

1) Application Number: APP0090157

Applicant: J NGWENYA ID NO. 5203036406085

Association: MASIHAMBISANE BARA BUFFALO FLATS

I.A

9)

5) Existing Licence Holder: NOT APPLICABLE

ID NO. NOT APPLICABLE

2) Gazette Number: LGKZNG13-2017-JUL

4) Applicant Address: SCARAENSBURG NEWCASTLE KWAZULU-NATAL 2940

Existing Licence Holder Address:

NOT APPLICABLE

7) Type of application: NEW OPERATING LICENCE 8) Operating Licence Number: NOTAVAILABLE

Vehicle Type: MINIBUS 10) 1 X 22 (SEATED) + 0 (STANDING)

11) Region: AMAJUBA

12.1 FROM MDAKANE TAXI RANK JOIN ROAD P272, ANNADALE MINE, ROOI POINT FARM, SHARPSTONE LAKE, KALVLAKTE, MBABANE, EMOYENI, NTENDEKA, HAALBOOM, JOIN P296 NINE MILES JOIN P283, CAVAN FARM, KWAMATHUKUZA JOIN N11 VIA EMMASOTSHENI ENTER ALLEN ST, TURN LEFT KIRKLAND STREET, TURN RIGHT VOORTREKKER ST, TURN LEFT TERMINUS ST ENTER APPROVED NEWCASTLE TAXI RANK AND RETURN.

12.2 MDAKANE TO NEWCASTLE.

FROM MDAKANE APPROVED TAXI RANK JOIN P38 ROAD PICK AND DROP KILKEEL, MFUNDWENI, FAIBREEZE JOIN P296 JOKIS, SPRINGBOK, NAAS FARM, KWARAMLAN, MAFAHLAWANE, UBUHLEBOMZINYATHI, TOP RANK P296, 42 COMPLEX OFFLOADING AND LOADING AT ALL POINTS, NINE MILES JOIN P483, CAVAN FARM PICK AND DROP PROCEED TO KWAMATHUKUZA TURN RIGHT ASIPHEPHE DRIVE. ENTER INDUSTRIAL AREA PASS N11 JOIN ALBERT STREET, TURN LEFT KIRKLAND STREET, TURN RIGHT VOORTREKKER ST, TURN LEFT TERMINUS ST ENTER TAXI RANK AND RETURN TO SUTHERLAND ST, TURN LEFT YORK ST OR HOSPITAL ST AND TURN RIGHT ALLEN STREET. RESCTRICTIONS? NO RESTRICTION TO AND FROM.

12.3 NEWCASTLE TO DURBAN.

FROM NEWCASTLE APPROVED TAXI RANK, PROCEED ACROSS TERMINUS ST, TURN RIGHT AT VOORTREKKER STREET, TURN LEFT TO KIRKLAND STREET, TURN RIGHT ENTER ALLEN STREET PROCEED STRAIGHT, TURN RIGHT TO N11, TURN LEFT TO HELPMEKKAR, TURN RIGHT TO PETERS ROAD, TURN RIGHT COLENSO ROAD, TURN LEFT TO R103, TURN LEFT TO N3, PROCEED TO MOOIRIVER TOLLGATE, MARIANHILL TOLLGATE, VIA PINETOWN. TURN LEFT TO ALICE STREET TURN LEFT TO ALBERT ROAD, UMNGENI ROAD AND OSBORN ROAD. RETURN WITH THE SAME ROUTE TO NEWCASTLE.

12.4 FROM NEWCASTLE TAXI RANK PROCEED ACROOS TERMINUS STREET INTO VOORTREKKER STREET, TURN LEFT AT KIRKLAND STREET, TURN RIGHT AT ALLEN STREET PROCEED STRAIGHT VIA ARBOR PARK SURBURB, TURN LEFT N11 ROAD PROCEED STRAIGHT TURN RIGHT TO P483 ROAD, VIA BLAAUBOSCH OSIZWENI TO UTRECHT, TURN RIGHT AT UTRECHT ROAD INTERSECTION ENTER R34 ROAD PROCEED STRAIGHT, TURN LEFT AT BLOODRIVER ENTER R33 ROAD AND CROSS ROADS STRAIGHT VIA STILWATER BP GARAGE ON ROAD TO VRYHEID, TURN RIGHT ACROSS ROADS BEFORE ENTERING VRYHEID PROCEED ON R34 ROAD VIA VRYHEID. PROCEED STRAIGHT VIA ULUNDI, VIA MELMOTH, TURN LEFT AT ENKWALINI NDUNDULU AREA. PROCEED STRAIGHT ON R34 ENTER EMPANGENI TAXI RANK. RETURN SAME ROUTE TO NEWCASTLE.

12.5 NEWCSATLE TO PONGOLA.

FROM NEWCASTLE TAXI RANK PROCEED STRAIGHT ACROSS TERMINUS STREET INTO VOORTREKKER STREET, TURN LEFT AT KIRKLAND STREET TURN RIGHT AT ALLEN STREET (MAIN STREET) PROCEED STRAIGHT VIA ARBOR PARK SURBURB, TURN LEFT ENTER N11 ROAD, PROCEED STRAIGHT TURN RIGHT INTO R483 VIA OSIZWENI TO UTRECH, TURN RIGHT UTRECHT ROAD INTERSECTION ENTER R34 ROAD PROCEED STRAIGHT, TURN LEFT AT BLOODRIVER ROAD INTERSECTION ENTER R33 AND R34 PROCEED STRAIGHT VIA STILWATER BP GARAGE, TURN RIGHT AT CROSS-ROAD BEFORE REACHING VRYHEID PROCEED ON R34 VIA BHEKUZULU TOWNSHIP ENTER R69 ROAD, LOUWSBURG, TURN LEFT AT ROAD INTERSECTION ENTER R66 ROAD VIA MAGUDU, TURN LEFT ENTER N2 ROAD PROCEED STRAIGHT ENTER PONGOLA TAXI RANK, RETURN SAME ROUTE TO NEWCASTLE.



GAZETTE LGKZNG13-2017-JUL REGION: ALL

# 12.6 NEWCASTLE TO LADYSMITH.

FROM NEWCASTLE APPROVED TAXI RANK PROCEED ACROSS TERMINUS STREET ENTER VOORTREKKER STREET, TURN LEFT AT KIRKLAND STREET, TURN RIGHT ENTER ALLEN STREET TURN RIGHT TO N11 JOIN CRAWCHAW STREET, TURN LEFT ENTERLADYSMITH APPROVED TAXI RANK RETURN WITH THE SAME ROUTE TO NEWCASTLE.

12.7 NEWCASTLE TAXI RANK TO PIET RETIEF.

FROM NEWCASTLE TAXI RANK ENTER TERMINUS STREET, TURN RIGHT AT VOORTREKKER STREET, PROCEED STRAIGHT TURN LEFT AT KIRKLAND STREET, TURN LEFT INTO ALLEN STREET PROCEED STRAIGHT, TURN LEFT NEAR R T L OFFICE INTO N11 ROAD PROCEED STRAIGHT, TURN RIGHT AT DE KOCK STREET INTO R543, PROCEED STRAIGHT VIA VUKUZAKHE TOWNSHIP PROCEED ALONG R543 ENTER VAN REBEEK STREET AT WAKKERSTROOM ENTER R543 PROCEED STRAIGHT VIA ZUIDEND STREET PROCEED STRAIGHT TURN LEFT INTO WESTEND STREET ENTER APPROVED PIET RETIEF TAXI RANK. RETURN WITH SAME ROUTE TO NEWCASTLE.

12.8 NEWCASTLE TO ERMELO.

FROM NEWCASTLE TAXI RANK LEFT KIRKLAND LEFT ALLEN INTO N11 ERMELO TAXI RANK AND RETURN. NO LOADING AND OFFLOADING ALONG N11 UNTIL ERMELO TAXI TANK AND RETURN.

12.9 NEWCASTLE TO STANDERTON

FROM NEWCASTLE TAXI RANK LEFT VOORTREKKER STREET TURN LEFT KIRKLAND STREET INTO ALLEN STREET LEFT N11 INTO R23 LEFT TO STANDERTON TAXI RANK AND RETURN.

- 12.10 FROM NEWCASTLE APPROVED TAXI RANK PROCEED ACROSS TERMINUS STREET, ENTER VOORTREKKER STREET, TURN LEFT TO KIRKLAND STREET, TURN RIGHT ENTER ALLEN STREET, TURN LEFT TO N11, TURN LEFT TO HELPMEKKAR ROAD, TURN RIGHT TO PETERS ROAD THROUGH INDUSTRIAL, TURN RIGHT TO PETERS ROAD TURN RIGHT TO COLENSO ROAD, ROAD TURN RIGHT TO N3, TURN LEFT TO EAST STREET ENTER PIETERMARITZBURG APPROVED TAXI RANK. RETURN WITH THE SAME ROUTE TO NEWCASTLE.
- 12.11 FROM NEWCSTLE APPROVED TAXI RANK, PROCEED ACROSS TERMINUS STREET INTO VOORTREKKER STREET, TURN LEFT TO KIRKLAND STREET, TURN RIGHT ENTER ALLEN STREET PROCEED STRAIGHT, TURN RIGHT TO N11 PASS LADYSMITH INTO N3 DROP OFF HARRISMITH AND STRAIGHT, TURN RIGHT TO N11 PASS LADYSMITH INTO N3 DROP OFF HARRISMITH AND PROCEED TO QWAQWA TAXI RANK AND RETURN WITH PASSENGERS VIA SAME ROUTE.
- 12.12 NEWCASTLE TO JOHANNESBURG / BARAGWANATH.

FROM NEWCASTLE APPROVED TAXI RANK, PROCEED ACROSS TERNINUS STREET INTO VOORTREKKER STREET, TURN LEFT TO KIRKLAND STREET, TURN LEFT TO ALLEN STREET, TURN LEFT TO MEMEL ROAD FROM MEMEL ROAD JOIN R34 AND THEN PROCEED UP TO N3 AND THEN RIGHT TO JOHANNESBURG. PROCEED WITH N3 LEFT INTO M2 WEST AND THEN OFF-RAMP LEFT INTO HARROW ROAD AND THEN LEFT INTO MOSELEY ROAD, STREET, TURN RIGHT INTO END STREET INTO JEPPE STREET RIGHT INTO VONVEILEGH THEN LEFT INTO PLEIN STREET AND THEN TURN RISSIK STREET TURN RIGHT BEVIERS STREET TURN LEFT INTO WANDERERS STREET LEFT INTO PARK CITY TAXI RANK. FROM N3 TURN LEFT INTO N12 TURN LEFT INTO OLD POTCHESTROOM ROAD TURN LEFT INTO BARAGWANATH RANK.

12.13 NEWCASTLE TO SPRINGS.

FROM NEWCASTLE TAXI RANK LEFT VOORTREKKER STREET TURN LEFT KIRKLAND STREET INTO ALLEN STREET LEFT N11 INTO R23 LEFT TO STANDERTON, PROCEED TO BULFOUR TURN LEFT NIGEL TO SPRINGS TAXI RANK AND RETURN.

12.14 NEWCASTLE TO VREENIGING.

FROM NEWCASTLE TAXI RANK IN TERMINUS STREET LEFT VOORTREKKER STREET TURN LEFT KIRKLAND STREET INTO ALLEN STREET LEFT INTO R34 RIGHT INTO R103 LEFT INTO N3 LEFT INTO R54 LEFT INTO GENERAL HERTZORG ROAD LEFT INTO UNION LEFT TO VEREENING TAXI RANK AN RETURN.

12.15 NEWCATSLE TO BLOEMFONTEIN.

FROM NEWCASTLE TAXI RANK IN TERMINUS STREET LEFT VOORTREKKER TURN LEFT KIRKLAND STRET INTO ALLEN STREET LEFT INTO R34 TURN LEFT INTO R103 TURN RIGHT INTO R714 TURN LEFT INTO R26 CORNER OF OXFORD & GOLD STREET TO BETHLEHEM PROCEED TO WELKOM AND TURN TO BLOEMFONTEIN TAXI RANK AND RETURN.



**GAZETTE** LGKZNG13-2017-JUL REGION: ALL

12.16 OSIZWENI TO KWA-MDAKANE.

FROM OSIZWENI (TOP - RANK) P296 ROAD PASS UBUHLEBOMZINYATHI,MAFAHLAWANE,KWARMLAN,NAAS FARM,SPRINGBOK,JKIS JOIN P38 ROAD FAIRBREEZE,MFUNDWENI,KILKEEL TO APPROVED MDAKANE TAXI RANK.DIRECT AND RETURN.



LGKZNG13-2017-JUL REGION: ALL

1) Application Number: APP0090159

 Applicant: J NGWENYA ID NO. 5203036406085

Association: MASIHAMBISANE BARA BUFFALO FLATS

T.A

5) Existing Licence Holder: NOT APPLICABLE

**ID NO. NOT APPLICABLE** 

2) Gazette Number: LGKZNG13-2017-JUL

4) Applicant Address: P.O BOX 197 DANNHAUSER KWAZULU-NATAL 3080

Existing Licence Holder Address:

NOT APPLICABLE

7) Type of application: NEW OPERATING LICENCE 8) Operating Licence Number: NOTAVAILABLE

9) Vehicle Type: MINIBUS 10) 1 X 16 (SEATED) + 0 (STANDING)

11) Region: AMAJUBA

12.1 FROM MDAKANE TAXI RANK JOIN ROAD P272, ANNADALE MINE, ROOI POINT FARM, SHARPSTONE LAKE, KALVLAKTE, MBABANE, EMOYENI, NTENDEKA, HAALBOOM, JOIN P296 NINE MILES JOIN P283, CAVAN FARM, KWAMATHUKUZA JOIN N11 VIA EMMASOTSHENI ENTER ALLEN ST, TURN LEFT KIRKLAND STREET, TURN RIGHT VOORTREKKER ST, TURN LEFT TERMINUS ST ENTER APPROVED NEWCASTLE TAXI RANK AND RETURN.

12.2 MDAKANE TO NEWCASTLE

FROM MDAKANE APPROVED TAXI RANK JOIN P38 ROAD PICK AND DROP KILKEEL, MFUNDWENI, FAIBREEZE JOIN P296 JOKIS, SPRINGBOK, NAAS FARM, KWARAMLAN, MAFAHLAWANE, UBUHLEBOMZINYATHI, TOP RANK P296, 42 COMPLEX OFFLOADING AND LOADING AT ALL POINTS, NINE MILES JOIN P483, CAVAN FARM PICK AND DROP PROCEED TO KWAMATHUKUZA TURN RIGHT ASIPHEPHE DRIVE. ENTER INDUSTRIAL AREA PASS N11 JOIN ALBERT STREET, TURN LEFT KIRKLAND STREET, TURN RIGHT VOORTREKKER ST, TURN LEFT TERMINUS ST ENTER TAXI RANK AND RETURN TO SUTHERLAND ST, TURN LEFT YORK ST OR HOSPITAL ST AND TURN RIGHT ALLEN STREET. RESCTRICTIONS ? NO RESTRICTION TO AND FROM.

12.3 NEWCASTLE TO DURBAN.

FROM NEWCASTLE APPROVED TAXI RANK, PROCEED ACROSS TERMINUS ST, TURN RIGHT AT VOORTREKKER STREET, TURN LEFT TO KIRKLAND STREET, TURN RIGHT ENTER ALLEN STREET PROCEED STRAIGHT, TURN RIGHT TO N11, TURN LEFT TO HELPMEKKAR, TURN RIGHT TO PETERS ROAD, TURN RIGHT COLENSO ROAD, TURN LEFT TO R103, TURN LEFT TO N3, PROCEED TO MOOIRIVER TOLLGATE, MARIANHILL TOLLGATE, VIA PINETOWN. TURN LEFT TO ALICE STREET TURN LEFT TO ALBERT ROAD, UMNGENI ROAD AND OSBORN ROAD. RETURN WITH THE SAME ROUTE TO NEWCASTLE.

12.4 FROM NEWCASTLE TAXI RANK PROCEED ACROOS TERMINUS STREET INTO VOORTREKKER STREET, TURN LEFT AT KIRKLAND STREET, TURN RIGHT AT ALLEN STREET PROCEED STRAIGHT VIA ARBOR PARK SURBURB, TURN LEFT N11 ROAD PROCEED STRAIGHT TURN RIGHT TO P483 ROAD, VIA BLAAUBOSCH OSIZWENI TO UTRECHT, TURN RIGHT AT UTRECHT ROAD INTERSECTION ENTER R34 ROAD PROCEED STRAIGHT, TURN LEFT AT BLOODRIVER ENTER R33 ROAD AND CROSS ROADS STRAIGHT VIA STILWATER BP GARAGE ON ROAD TO VRYHEID, TURN RIGHT ACROSS ROADS BEFORE ENTERING VRYHEID PROCEED ON R34 ROAD VIA VRYHEID. PROCEED STRAIGHT VIA ULUNDI, VIA MELMOTH, TURN LEFT AT ENKWALINI NDUNDULU AREA. PROCEED STRAIGHT ON R34 ENTER EMPANGENI TAXI RANK. RETURN SAME ROUTE TO NEWCASTLE.

12.5 NEWCSATLE TO PONGOLA.

FROM NEWCASTLE TAXI RANK PROCEED STRAIGHT ACROSS TERMINUS STREET INTO VOORTREKKER STREET, TURN LEFT AT KIRKLAND STREET TURN RIGHT AT ALLEN STREET (MAIN STREET) PROCEED STRAIGHT VIA ARBOR PARK SURBURB, TURN LEFT ENTER N11 ROAD, PROCEED STRAIGHT TURN RIGHT INTO R483 VIA OSIZWENI TO UTRECH, TURN RIGHT UTRECHT ROAD INTERSECTION ENTER R34 ROAD PROCEED STRAIGHT, TURN LEFT AT BLOODRIVER ROAD INTERSECTION ENTER R33 AND R34 PROCEED STRAIGHT VIA STILWATER BP GARAGE, TURN RIGHT AT CROSS-ROAD BEFORE REACHING VRYHEID PROCEED ON R34 VIA BHEKUZULU TOWNSHIP ENTER R69 ROAD, LOUWSBURG, TURN LEFT AT ROAD INTERSECTION ENTER R66 ROAD VIA MAGUDU, TURN LEFT ENTER N2 ROAD PROCEED STRAIGHT ENTER PONGOLA TAXI RANK, RETURN SAME ROUTE TO NEWCASTLE.



REGION: ALL

#### 12.6 NEWCASTLE TO LADYSMITH.

FROM NEWCASTLE APPROVED TAXI RANK PROCEED ACROSS TERMINUS STREET ENTER VOORTREKKER STREET, TURN LEFT AT KIRKLAND STREET, TURN RIGHT ENTER ALLEN STREET TURN RIGHT TO N11 JOIN CRAWCHAW STREET, TURN LEFT ENTERLADYSMITH APPROVED TAXI RANK RETURN WITH THE SAME ROUTE TO NEWCASTLE.

12.7 NEWCASTLE TAXI RANK TO PIET RETIEF.

FROM NEWCASTLE TAXI RANK ENTER TERMINUS STREET, TURN RIGHT AT VOORTREKKER STREET, PROCEED STRAIGHT TURN LEFT AT KIRKLAND STREET, TURN LEFT INTO ALLEN STREET PROCEED STRAIGHT, TURN LEFT NEAR R T L OFFICE INTO N11 ROAD PROCEED STRAIGHT, TURN RIGHT AT DE KOCK STREET INTO R543, PROCEED STRAIGHT VIA VUKUZAKHE TOWNSHIP PROCEED ALONG R543 ENTER VAN REBEEK STREET AT WAKKERSTROOM ENTER R543 PROCEED STRAIGHT VIA ZUIDEND STREET PROCEED STRAIGHT TURN LEFT INTO WESTEND STREET ENTER APPROVED PIET RETIEF TAXI RANK. RETURN WITH SAME ROUTE TO NEWCASTLE.

12.8 NEWCASTLE TO ERMELO.

FROM NEWCASTLE TAXI RANK LEFT KIRKLAND LEFT ALLEN INTO N11 ERMELO TAXI RANK AND RETURN. NO LOADING AND OFFLOADING ALONG N11 UNTIL ERMELO TAXI TANK AND RETURN.

12.9 NEWCASTLE TO STANDERTON.

FROM NEWCASTLE TAXI RANK LEFT VOORTREKKER STREET TURN LEFT KIRKLAND STREET INTO ALLEN STREET LEFT N11 INTO R23 LEFT TO STANDERTON TAXI RANK AND RETURN.

- 12.10 FROM NEWCASTLE APPROVED TAXI RANK PROCEED ACROSS TERMINUS STREET, ENTER VOORTREKKER STREET, TURN LEFT TO KIRKLAND STREET, TURN RIGHT ENTER ALLEN STREET, TURN LEFT TO N11, TURN LEFT TO HELPMEKKAR ROAD, TURN RIGHT TO PETERS ROAD THROUGH INDUSTRIAL, TURN RIGHT TO PETERS ROAD TURN RIGHT TO COLENSO ROAD, ROAD TURN RIGHT TO N3, TURN LEFT TO EAST STREET ENTER PIETERMARITZBURG APPROVED TAXI RANK. RETURN WITH THE SAME ROUTE TO NEWCASTLE.
- 12.11 FROM NEWCSTLE APPROVED TAXI RANK, PROCEED ACROSS TERMINUS STREET INTO VOORTREKKER STREET, TURN LEFT TO KIRKLAND STREET, TURN RIGHT ENTER ALLEN STREET PROCEED STRAIGHT, TURN RIGHT TO N11 PASS LADYSMITH INTO N3 DROP OFF HARRISMITH AND STRAIGHT, TURN RIGHT TO N11 PASS LADYSMITH INTO N3 DROP OFF HARRISMITH AND PROCEED TO QWAQWA TAXI RANK AND RETURN WITH PASSENGERS VIA SAME ROUTE.
- 12.12 NEWCASTLE TO JOHANNESBURG / BARAGWANATH.

FROM NEWCASTLE APPROVED TAXI RANK, PROCEED ACROSS TERNINUS STREET INTO VOORTREKKER STREET, TURN LEFT TO KIRKLAND STREET, TURN LEFT TO ALLEN STREET, TURN LEFT TO MEMEL ROAD FROM MEMEL ROAD JOIN R34 AND THEN PROCEED UP TO N3 AND THEN RIGHT TO JOHANNESBURG. PROCEED WITH N3 LEFT INTO M2 WEST AND THEN OFF-RAMP LEFT INTO HARROW ROAD AND THEN LEFT INTO MOSELEY ROAD, STREET, TURN RIGHT INTO END STREET INTO JEPPE STREET RIGHT INTO VONVEILEGH THEN LEFT INTO PLEIN STREET AND THEN TURN RISSIK STREET TURN RIGHT BEVIERS STREET TURN LEFT INTO WANDERERS STREET LEFT INTO PARK CITY TAXI RANK. FROM N3 TURN LEFT INTO N12 TURN LEFT INTO OLD POTCHESTROOM ROAD TURN LEFT INTO BARAGWANATH RANK.

12.13 NEWCASTLE TO SPRINGS.

FROM NEWCASTLE TAXI RANK LEFT VOORTREKKER STREET TURN LEFT KIRKLAND STREET INTO ALLEN STREET LEFT N11 INTO R23 LEFT TO STANDERTON, PROCEED TO BULFOUR TURN LEFT NIGEL TO SPRINGS TAXI RANK AND RETURN.

12.14 NEWCASTLE TO VREENIGING

FROM NEWCASTLE TAXI RANK IN TERMINUS STREET LEFT VOORTREKKER STREET TURN LEFT KIRKLAND STREET INTO ALLEN STREET LEFT INTO R34 RIGHT INTO R103 LEFT INTO N3 LEFT INTO R54 LEFT INTO GENERAL HERTZORG ROAD LEFT INTO UNION LEFT TO VEREENING TAXI RANK AN RETURN.

12.15 NEWCATSLE TO BLOEMFONTEIN.

FROM NEWCASTLE TAXI RANK IN TERMINUS STREET LEFT VOORTREKKER TURN LEFT KIRKLAND STRET INTO ALLEN STREET LEFT INTO R34 TURN LEFT INTO R103 TURN RIGHT INTO R714 TURN LEFT INTO R26 CORNER OF OXFORD & GOLD STREET TO BETHLEHEM PROCEED TO WELKOM AND TURN TO BLOEMFONTEIN TAXI RANK AND RETURN.

# **CONTINUES ON PAGE 258 - PART 3**



# KwaZulu-Natal Province KwaZulu-Natal Province Isifundazwe saKwaZulu-Natali

## Provincial Gazette • Provinsiale Koerant • Igazethi Yesifundazwe

(Registered at the post office as a newspaper) • (As 'n nuusblad by die poskantoor geregistreer) (Irejistiwee njengephephandaba eposihhovisi)

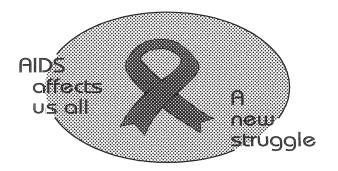
**PIETERMARITZBURG** 

Vol. 11

3 AUGUST 2017 3 AUGUSTUS 2017 3 KUNCWABA 2017 No. 1863

# Part3 of 3

# We all have the power to prevent AIDS



Prevention is the cure

AIDS HEWUNE

0800 012 322

DEPARTMENT OF HEALTH

N.B. The Government Printing Works will not be held responsible for the quality of "Hard Copies" or "Electronic Files" submitted for publication purposes







**GAZETTE** LGKZNG13-2017-JUL REGION: ALL

12.16 OSIZWENI TO KWA-MDAKANE.

FROM OSIZWENI (TOP - RANK) P296 ROAD PASS UBUHLEBOMZINYATHI,MAFAHLAWANE,KWARMLAN,NAAS FARM,SPRINGBOK,JKIS JOIN P38 ROAD FAIRBREEZE,MFUNDWENI,KILKEEL TO APPROVED MDAKANE TAXI RANK.DIRECT AND RETURN.



REGION: ALL

1) Application Number: APP0090164

 Applicant: SF MBHELE ID NO. 7608295411089

Association: CITY TAXI OWNERS ASSOCIATION

5) Existing Licence Holder: NOT APPLICABLE ID NO. NOT APPLICABLE

7) Type of application: NEW OPERATING LICENCE

9) Vehicle Type: MINIBUS

11) Region: UMGUNGUNDLOVU

2) Gazette Number: LGKZNG13-2017-JUL

4) Applicant Address: 14 ANNE STAFFORD DRIVE MONTROSE PMBURG 3201

Existing Licence Holder Address: NOT APPLICABLE

8) Operating Licence Number: LGKZN0403000828

**10)** 1 X 15 (SEATED) + 0 (STANDING)

12.1 DURBAN INBOUND (FORWARD) FROM (ORIGIN): RETIEF STREET RANK NO.3-CHURCH STREET TO PIETERMARITZ (KPC0038) VIA: RETIEF, PRINCE, GEORGE, GARFIEL, CHURCH, RETIEF, PRINCE ALFRED, ECHO, OHRTMANN, N3 TO (DESTINATION): DURBAN OUTBOUND (RETURN) FROM (ORIGIN): DURBAN VIA: N3, CHURCH, RETIEF TO (DESTINATION): RETIRF STREET RANK NO.3-CHURCH TO PIETERMARITZ (KPX0038)

12.2 RETIEF STREET TAXI RANK – DURBAN METRO
INBOUND (FORWARD) FROM (ORIGIN): RETIEF STREET RANK NO.3-CHURCH STREET TO
PIETERMARITZ (KPC0038)VIA: RETIEF, PRINCE, GEORGE, GARRIEL, CHURCH, RETIEF, PRINCE ALFRED,
ECHO, OHRTMANN, N3 TO (DESTINATION)DURBAN
OUTBOUND

(RETURN)FROM (ORIGIN): DURBAN VIA N3, CHURCH, RETIEF TO (DESTINATION): RETIEF STREET RANK NO.3-CHURCH TO PIETERMARITZ (KPX0038).



LGKZNG13-2017-JUL REGION: ALL

1) Application Number: APP0090174

3) Applicant: JT MDADANE ID NO. 5806145936089

Association: DASSENHOEK TAXI ASSOCIATION

5) Existing Licence Holder: NOT APPLICABLE ID NO. NOT APPLICABLE

7) Type of application: RENEWAL AND COV AND INCREASE IN CARRYING CAPACITY

9) Vehicle Type: MINIBUS

11) Region: DURBAN WEST

2) Gazette Number: LGKZNG13-2017-JUL

4) Applicant Address: P.O BOX11355 ASHDOWN 3605

6) Existing Licence Holder Address: NOT APPLICABLE

8) Operating Licence Number: LKNKZN015226

**10)** 1 X 22 (SEATED) + 0 (STANDING)

#### 12.1 ROUTE 1 DASSENHOEK TO PINETOWN VIA GERMANY

Forward: Depart from Dassenhoek Taxi Rank turn left into Milky Way,proceed and turn left into Old Richmond Road M1 which becomes Richmond Road then turn left into Glenuegie Road,turn right into Lauth and then left into Crompton Street,turn left into Shepstone Road,right into Escombe Road and left into ChelseA Avenue and left into New Germany Shopping Centre. Return: Depart from New Germany drop off/pick up point turn right into Chelasea Avenue and then right into Escombe Road,left into Shepstone Road and right into Crompton proceed and turn right into Old Main Road then left into Anderson Street Taxi Rank in Pinetown, turn left into Old Main Road which become Richmond Road M1 then the rest is the same as forward route.

#### 12.2 ROUTE 2 DASSENHOEK TO DURBAN

Forward: Depart from Dassenhoek Taxi rank into Milky Way,proceed straight and turn left into Old Richmond Road M1 which becomes Richmond Road,turn right onto the N3 Free Way ramp towards Durban,proceed along Old dutch Road which becomes Alice Street then right into Market Road and right again into Service Road then proceed to University Avenue Rank No.98 Return: Depart from Rank No.98 University Avenue turn right into lancers road and right into Aliwal Road then into Canon Gate Road and proceed onto the N3 Free Way ramp, proceed along N3 Free Way and turn left into Richmond Road M1 which becomes Old Richmond Road,turn right onto Milky Way then the rest is the same as forward route.

12.3 ROUTE 3 DASSENHOEK TO WESTMEAD VIA MARIANRIDGE,KTT,NPA AND SURPRISE FARM Forward:Depart from Dassenhoek Taxi Rank proceed along Mulky and turn left into M1 which becomes Richmond Road,turn left into Swanfield Road,left into Aubrey Road then left into Gilits Road and left into Westmead Taxi Stop.

Return: Depart from Westmead Taxi Stop turn right into Swanfield Road, right into Richmond Road, which becomes M1, turn right into Milky Way and proceed to Dassenhoek.

#### **12.4** Route 4

Conditions:

- 1. PASSENGERS MAY BE PICKED UP AND/OR SET DOWN ONLY AT DESIGNATED TAXI RANKS OR TAXI STOPS, WHICH EXCLUDE BUS STOPS.
- 2. ON INBOUND TRIP TO DURBAN, NO PASSENGERS MAY BE PICKED UP EN ROUTE FROM ENTERING N3, UNTIL REACHING UNIVERSITY AVENUE TAXI RANK.
- 3. ON THE RETURN TRIP TO DASSENHOEK, NO PASSENGERS MAY BE SET DOWN UNTIL RACHING MILKY WAY.
- 4. ENTRY OR RANKING ON PRIVATE PROPERTY IS NOT PERMITTED WITHOUT THE WRITTEN PERMISSION OF THE LANDLORD, A COPY OF WHICH MUST BE SUPPLIED TO THE BOARD.
  5. WITHOUT HAVING ENTERED INTO AN AGREEMENT WITH OTHER OPERATORS ON A COMMON ROUTE AS CONTEMPLATED BY SECTION 88(2)(B)OF ACT 22 OF 2000, THE PICKING UP OR SETTING DOWN OF PASSENGERS ON SUCH ROUTE IS NOT PERMITTED. A COPY OF SUCH AGREEMENT MUST BE SUPPLIED TO THE BOARD.
- 6. AT RANKS, WHETHER ON-STREET OR OFF-STREET, ONLY THE TAXIS THAT CAN BE ACCOMODATED IN THE DEMARCATED AREA MAY OCCUPY THE RANK. EXCESS VEHICLES MUST HOLD ELSEWHERE.



**REGION: ALL** 

LGKZNG13-2017-JUL

1) Application Number: APP0090176

3) Applicant: B HLOPHE ID NO. 5710260646087

Association: KLIPRIVER TAXI ASSOCIATION

5) Existing Licence Holder: ZA HLOPHE

ID NO. 5711085536081

6) Existing Licence Holder Address:

Gazette Number: LGKZNG13-2017-JUL

P O BOX 9948 LADYSMITH KWAZULU NATAL KWA-ZULU NATAL

Applicant Address:

P.O BOX 9948

LADYSMITH 3370

3370

2)

4)

7) Type of application: DECEASED TRANSFER 8) Operating Licence Number: LKNKZN0154117

9) Vehicle Type: NOT AVAILABLE 10) 1 X 15 (SEATED) + 0 (STANDING)

11) Region: UTHUKELA

#### 12.1 35. EZAKHENI TO LADYSMITH/LYELL STREET TAXI RANK

#### ROUTE ONE:

A'INBOUND: From Ezakheni Taxi Rank at Shaka Street, along Shaka Street turn into P325 load and offload, along P325 turn left into Helpmekaar Road load and offload into Danskraal load and offload, along Helpmekaar Road turn left into Newcastle Road, turn left into Thompson Road into Illing Road load and offload along Illing Road turn right into Alfred Street turn left into Crawshaw Road into Lyeel Street, turnright into Lyell Street Taxi Rank. Or proceed along Alfred Street, turn left into Murchison Street offload along Murchison turn left into King Street turn left into Lyell Street and turn right into Lyell Street Taxi Rank.

BOUTBOUND; From Lyell Street Taxi rank turn left into Queen Street, turn right into Lyell Street along Lyeel Street into Crashshaw Road along Crawshaw Road into Newcastle Road along Newcastle Road turn right into Helpmekaar Road along Helpmekaar Road turn right into P323 Road along P325 Road turn right into Shaka Street in Ezakheni Taxi Rank.

ROUTE TWO

'A INBOUND : From Ezakheni D Section bus terminus Stimela Road along Stimela Road turn left into P333 turn left into Ezakheni Industrial Area(Pieters)

'Boutbound: Use the same route as per forward route.



LGKZNG13-2017-JUL

**REGION: ALL** 

1) Application Number: APP0090178

3) Applicant: B HLOPHE ID NO. 5710260646087

Association: KLIPRIVER TAXI ASSOCIATION

Type of application: DECEASED TRANSFER

5) Existing Licence Holder: ZA HLOPHE

ID NO. 5711085536081

2) Gazette Number: LGKZNG13-2017-JUL

4) Applicant Address: P.O BOX 9945 LADYSMITH 3370

6) Existing Licence Holder Address:

P O BOX 9948 LADYSMITH KWA-ZULU NATAL

3370

8) Operating Licence Number: LKNKZN0119455

10) 1 X 15 (SEATED) + 0 (STANDING)

9) Vehicle Type: NOT AVAILABLE

11) Region: UTHUKELA

12.1 CHARTER SERVICE:

FROM KLIPRIVER TAXI RANK TO POINTS WITHIN THE PROVINCE OF KWAZULU-NATAL ONLY. NO PICKING UP OR SETTING DOWN OF PASSENGERS EN ROUTE.

12.2

7)

#### CONDITIONS/RESTRICTIONS

- 1. Passengers may be picked up and/or set down only at designated Taxi Rank or Taxi Stop, which shall exclude Bus Stops.
- 2. On the inbound trip to Durban, Newcastle, Dundee, Colenso, Greytown no passengers may be picked up enroute from leaving the magisterial of Klipriver until reaching the destination rank.
- 3. On the return trip to KKlipriver, no passengers may be set down until reaching the Magisterial District of Klipriver.
- 4. Entry or ranking on private property is not permitted without permission of the Landlord, a copy of which must be supplied to the Board before issue operating licence.
- 5. Without having entered into an agreement with other operators on a common route, as contemplated by section 88 (2) (B) of Act 22 of 2000, the picking up or setting down of passengers on such route is not permitted. A copy of such agreement must be supplied to the Board.
- 6. At ranks, whether on -street or off-street, only the taxis that can be accommodated in the demarcated area may occupy the rank, excess vehicles must hold elsewhere at designated holding areas.
- 7. Rank permits or letters of authority must be produced in respect of all ranks in municipal arrears, in particular major towns and cities.
- 8. The allocation of any route or portion of a route is subject to the condition that it has been approved and allocated in good faith and that such route will be invalid should it transpire that the route or portion thereof will, or has caused conflict due to it having been approved based on incorrect or false information supplied to the Board or as a result of an error. In such instance the operating licence must be returned to the Board for correction.
- 9. The vehicle must be covered by motor vehicle insurance as well as personal liability insurance.



GAZETTE LGKZNG13-2017-JUL REGION: ALL

#### 12.3 35. EZAKHENI TO LADYSMITH/LYELL STREET TAXI RANK

#### ROUTE ONE:

A'INBOUND: From Ezakheni Taxi Rank at Shaka Street, along Shaka Street turn into P325 load and offload, along P325 turn left into Helpmekaar Road load and offload into Danskraal load and offload, along Helpmekaar Road turn left into Newcastle Road, turn left into Thompson Road into Illing Road load and offload along Illing Road turn right into Alfred Street turn left into Crawshaw Road into Lyeel Street, turnright into Lyell Street Taxi Rank. Or proceed along Alfred Street, turn left into Murchison Street offload along Murchison turn left into King Street turn left into Lyell Street and turn right into Lyell Street Taxi Rank.

BOUTBOUND; From Lyell Street Taxi rank turn left into Queen Street, turn right into Lyell Street along Lyeel Street into Crashshaw Road along Crawshaw Road into Newcastle Road along Newcastle Road turn right into Helpmekaar Road along Helpmekaar Road turn right into P323 Road along P325 Road turn right into Shaka Street in Ezakheni Taxi Rank.

**ROUTE TWO** 

'A INBOUND: From Ezakheni D Section bus terminus Stimela Road along Stimela Road turn left into P333 turn left into Ezakheni Industrial Area(Pieters)

'Boutbound: Use the same route as per forward route.



LGKZNG13-2017-JUL

**REGION: ALL** 

1)	Application Number: APP0090193	2)	Gazette Number: LGKZNG13-2017-JUL				
	Applicant: NR DLAMINI	4)	Applicant Address:				
	ID NO. 7510195411088 Association: NONGOMA TAXI ASSOCIATION		PO BOX 1851 NONGOMA 3950				
	Existing Licence Holder: SIFISO HENRY NTULI ID NO. 7903045458088		Existing Licence Holder Address: PO BOX 1857 NONGOMA 3950				
7)	Type of application: NORMAL TRANSFER	8)	Operating Licence Number: LGKZN0803000855				
9) '	Vehicle Type: MINIBUS	10)	1 X 15 (SEATED) + 0 (STANDING)				
11)	Region: ZULULAND						
12.1	FROM NONGOMA TO ULUNDI AND RETURN						
12.2	FROM NONGOMA TO MANDINI AND RETURN						
12.3	FROM NONGOMA TO MTUBATUBA AND RETURN						
12.4	FROM NONGOMA TO HLABISA AND RETURN						
12.5	PROCEED ALONG R66 AND PASS ULUNDI AND MEL PROCEED INTO R34 AND PASS NDUNDULU AND THE SHOWE TOWN TURN LEFT TO TOTAL GARAGE (WUP WILL BE MADE). PROCEED ALONG R66 AND PASMADE), AND PROCEED TO DOKODWENI N2 ON-RANTHROUGH UMVOTI PLAZA AND PASS BALLITO AND NO PICKUPS), AND PROCEED ALONG M4 TO DURB, SOLDIERS WAY (DROP OFF AT THE KINGS GATE), WARWICK AVENUE, TURN RIGHT AND (DROP CAN ALBERT ROAD AND TURN RIGHT TO UMNGENI ROA APPROVED TAXI RANK. OFF LOAD, LOAD AND RETURN ALTERANTIVE ROUTE FROM APPROVED TAXI RANK IN NONGOMA FOLLO PROCEED ALONG N2 TOLL ROAD THROUGH UMVO TO UMNGENI ROAD, TURN LEFT AND DROP OFF AT ROAD AND DROP OFF AT KING'S GATE AND PROCE ALTERNATIVE ROUTE FROM APPROVED TAXI RANK IN NONGOMA, PROCE PROCEED ALONG N3, EXIT TO M13. DROP-OFF AT I AVENUE, INTO ALICE ROAD (DROP WILL BE MADE ARANK AT OSBORNE STREET AND RETURN ALONG	ROM APPROVED TAXI RANK IN NONGOMA FOLLOW ROUTE AS PER NO.1 ABOVE UP TO BALLITO, ROCEED ALONG N2 TOLL ROAD THROUGH UMVOTI PLAZA AND EXIT TO R102 AT THE GATEWAY MALL O UMNGENI ROAD, TURN LEFT AND DROP OFF AT THE DURBAN STATION, PROCEED TO LEOPOLD OAD AND DROP OFF AT KING'S GATE AND PROCEED ALONG AS DETAILED ABOVE.					
12.6	FROM NONGOMA TAXI RANK, TURN LEFT INTO R61 ONLY), AND TURN LEFT INTO R69, AND CROSS OVI AND BLOOD RIVIER T-JUNCTION TURN RIGHT INTO CAN BE MADE ONLY). PROCEED ALONG R34 AND FAND PROCEED TO NEWCASTLE, INTO NEWCASTLE THE FORWARD ROUTE IN REVERSE.	ER TO R34 F PASS C	R33 ALONG VRYHEID. PROCEED ALONG R33 PROCEED ALONG R34 TO UTRECHT (DROP DSIZWENI AND MADADENI (NO DROP ONLY)				
12.7	FROM NONGOMA TAXI RANK, TURN LEFT INTO R61 BE MADE ONLY), PROCEED ALONG R618 AND TURI TAXI RANK. OFFLOAD, LOAD AND RETURN ALONG	N LEFT	INTO R69, PROCEED ALONG TO VRYHEID				
12.8	FROM NONGOMA TAXI RANK, TURN RIGHT INTO RE (DROP CAN BE MADE), AND PROCEED TO MAGUDL ALONG N2 ROAD, ENTERING TOWN, AND TURN RIG OFF-LOAD, LOAD AND RETURN ALONG FORWARD	J ALON SHT TO	NG R66, AT THE T JUNCTION TURN LEFT O THE APPROVED TAXI RANK IN PONGOLA.				



REGION: ALL

- 12.9 FROM NONGOMA TAXI RANK, TURN LEFT TO MAIN ROAD AND PROCEED TO THE JUNCTION AND TAKE RIGHT ALONG R618 AT SIPHAMBANWENI, TURN LEFT ALONG P234, AND PASS EKUTHOKOZENI (PICK-UPS IS MADE SUBJECT TO CONDITION 5 BELOW), PROCEED ALONG P234 TO N2 AND CROSS OVER TO N2 TO MKHUZE MAIN ROAD AND TURN LEFT TO APPROVED TAXI RANK AT MKHUZE. OFFLOAD AND LOAD RETURN ALONG THE FORWARD ROUTE IN REVERSE.
- 12.10 FROM NONGOMA TAXI RANK TURN LEFT TO THE MAIN ROAD AT THE JUNCTION TURN RIGHT ALONG R618, AND PASS ALONG BUXEDEN AND HLABISA (NO PICK AND DROP MADE), PROCEED TO MATUBATUBA, AT THE N2 JUNCTION, TURN RIGHT INTO N2 AND PROCEED TO RICHARDS BAY (DROP IS MADE, NO PICKUPS). PROCEED ALONG R34 TO EMPANGENI AND DROP OFF ONLY PASSENGERS AT 'B' RANK AND PROCEED TO 'A' RANK. OFF-LOAD, LOAD AND RETURN ALONG THE FORWARD ROUTE IN REVERSE

#### ALTERNATIVE ROUTE

FROM NONGOMA TAXI RANK, TURN RIGHT ALONG R66 AND PASS ULUNDI (NO PICK OR DROP) AND PROCEED TO MELMOTH ALONG R66 AND DROP WILL BE MADE ONLY. PROCEED ALONG R34 TO NDUNDULU (DROP ONLY), AND PROCEED ALONG R34 TO EMPANGENI. OFFLOAD AND LOAD AT EMPANGENI 'A' RANK AND RETURN ALONG THE FORWARD ROUTE IN REVERSE.

12.11 FROM APPROVED TAXI RANK IN NONGOMA, INTO R618, AT ESIPHAMBANWENI TURN RIGHT INTO D1801 TO ESIKHOKHWANENI, TURN RIGHT INTO R618. AT ODUSHWINI AREA TURN RIGHT INTO D1856 TO ESIDINSINI AND PASS NJAMPELA AREA INTO D1810, TURN RIGHT INTO R66 INTO NONGOMA MAIN ROAD.

#### ALTERNATIVE ROUTE

FROM APPROVED TAXI RANK IN NONGOMA UP TO R618 PROCEED TO DUSHWINI, TURN LEFT INTO D1857 TO DONGOTHULI AREA, AND RETURN BACK TO R618 AND PROCEED TO ESINKONKONKO AREA, TURN LEFT INTO D2032 TO MTHWADLANA AREA AND RETURN BACK INTO R618 TO BUXEDEN TAXI RANK. OFFLOAD, LOAD AND RETURN ALONG THE FORWARD ROUTE IN REVERSE.



LGKZNG13-2017-JUL

**REGION: ALL** 

1) Application Number: APP0090194

3) Applicant: BJ ZWANE ID NO. 6309025331082

Association: KLIPRIVER TAXI ASSOCIATION

5) Existing Licence Holder: NOT APPLICABLE ID NO. NOT APPLICABLE

7) Type of application: NEW OPERATING LICENCE

9) Vehicle Type: MINIBUS

11) Region: UTHUKELA

2) Gazette Number: LGKZNG13-2017-JUL

4) Applicant Address: P.O BOX 4828 EZAKHENI 3381

6) Existing Licence Holder Address: NOT APPLICABLE

8) Operating Licence Number: NOTAVAILABLE

**10)** 1 X 15 (SEATED) + 0 (STANDING)

12.1 ROSBOOM TO LADYSMITH / LYLEE STREET TAXI RANK.

INBOUND

A. FROM ROSBOOM TAXI RANK D367 INTO SKIETDRIEFT ROAD OR PROCEED ALONG ROSBOOM ROAD AND TURN LEFT INTO R103 OFFLOAD AND LOAD OR ALONG SKIETDRIFT OFFLOAD AND LOAD, TURN INTO KLIPOORT, TURN INTO R103 AND TURN RIGHT INTO N11 AND TURN INTO LYLEE STREET TAXI RANK.

INBOUND.

B. FROM INSIMBINI TAXI RANK IN ROSBOOM GOODHOPE D367 TURN LEFT INTO R103 OFFLOAD AND LOAD AND TURN RIGHT INTO N11 INTO LYELL STREET TAXI RANK.

OUTBOUND.

C. FROM LYELL STREET TAXI RANK TURN LEFT INTO QUEEN STREET AND TURN LEFT INTO LYELL STREET INTO N11 AND TURN LEFT INTO R103 ROAD AND TURN RIGHT INTO SKIETDRIFT ROAD AND TURN INTO KIPOORT, OFFLOAD AND LOAD ALONG KLIPOORT AND TURN INTO D367 ROAD AND TURN RIGHT INTO ROSBOOM TAXI RANK. ALTERNATIVELY, FROM R103 ROAD TURN RIGHT INTO D367 OFFLOAD AND LOAD THEN PROCEED INTO INSIMBINI TAXI RANK, GOOD HOPE.



REGION: ALL

	Province of KwaZulu-Natal		REGION: ALL					
1)	Application Number: APP0090199	2)	Gazette Number: LGKZNG13-2017-JUL					
3)	Applicant: DUDU MONICA BUTHELEZI ID NO. 6503120951089 Association: INSELENI TAXI ASSOCIATION	4)	Applicant Address: P.O.BOX 2737 EMPANGENI 3800					
5)	Existing Licence Holder: NOT APPLICABLE ID NO. NOT APPLICABLE	6)	Existing Licence Holder Address: NOT APPLICABLE					
7)	Type of application: NEW OPERATING LICENCE	8)	Operating Licence Number: NOTAVAILABLE					
9)	Vehicle Type: MINIBUS	10)	1 X 15 (SEATED) + 0 (STANDING)					
11)	Region: UTHUNGULU							
12.1	NSELENI TO RICHARDS BAY.							
	ROUTE 1. FROM NSELENI TAXI RANK INTO N2, INTO R34 AN BRACKEHAM ROAD, INTO ALTON ROAD, INTO BU RICHARDS BAY TAXI RANK AND RETURN.							
12.2								
	NSELENI TAXI RANK TURN LEFT INTO N2, PROCEED ALONG N2 AND TURN RIGHT INTO R102 & PROCEED TO MTUBATUBA TAXI RANK AND RETURN.							
12.3	NSELENI INTO N2, PROCEED ALONG N2, TURN LE	EFT INT						
12.4	TURN RIGHT LEAVING N2 TO R34 ROAD TO EMPARIGHT BY USING TANNER ROAD, LEAVE TANNER	NSELENI TAXI RANK TO EMPANGENI TURN RIGHT JOINING N2 SOUTH DRIVING TO EMPANGENI RAIL, TURN RIGHT LEAVING N2 TO R34 ROAD TO EMPANGENI RAIL, TURN LEFT TO MAIN ROAD THEN TURN RIGHT BY USING TANNER ROAD, LEAVE TANNER ROAD STRAIGHT TO THE TAXI RANK AT EMPANGENI RAIL, THEN DRIVE TO EMPANDENI TAXI RANK AND RETURNI						
12.5	NSELENI TO MKHOMA.							
	FROM NSELENI TAXI RANK INTO BHEJANE ROAD, PROCEED ALONG BHEJANE, PASS MKHOMA (PICK UP PASSENGERS), MKHOMA TAXI RANK AND RETURN.							
12.6	NSELENI TO MABHUYENI.							
	FROM NSELENI TAXI RANK USING BHEJANE ROA PROCEED TO EMPANGENI AS PER ROUTE 4 ABO		ABHUYENI (PICK UP PASSENGER), RETURN OR					
12.7	NSELENI TO KWANGWANASE.							
	FROM NESLENI INTO N2, PROCEED ALONG N2 PASS MKHUZE & TURN LEFT INTO PS22/1 AND PROCEED INTO KWANGWANASE TAXI RANK AND RETURN.							

7)



**GAZETTE** 

LGKZNG13-2017-JUL **REGION: ALL** 

1) **Application Number: APP0090202** 

3) **Applicant:** □ DOREEN AND YOUNGSON TRADING ENTERPRISE CC

ID NO. 2009/081050/23

Association: DURBAN LINER TAXI ASSOCIATION

5) Existing Licence Holder: SV MNGUNI

**ID NO.** 7707276131086

Type of application: NORMAL TRANSFER

Vehicle Type: MINIBUS

11) Region: DURBAN CENTRAL

Gazette Number: LGKZNG13-2017-JUL 2)

4) Applicant Address: K68 UMLAZI **UMGAGA ROAD** KWAZULU NATAL 4066

**Existing Licence Holder Address:** J347 UMLAZI

DURBAN KWA-ZULU NATAL 4031

**Operating Licence Number:** 8) LGKZN1303000262

10) 1 X 15 (SEATED) + 0 (STANDING)

FROM THEATRE LANE, RANK NO. 82 WEST STREET, LEFT INTO RUSSELL STREET, RIGHT INTO ALICE 12.1 STREET, LEFT INTO ALBERT STREET INTO UMGENI ROAD, NO PICKING UP OF PASSENGERS, INTO NORTH COAST ROAD, RIGHT INTO OLD NORTH COAST ROAD TO RED HILL POST OFFICE, NO PICKING UP OF PASSENGERS AND RETURN ALONG NORTH COAST ROAD, UMGENI ROAD, SOLDIERS WAY, RIGHT INTO QUEEN STREET, RIGHT INTO RUSSELL STREET, LEFT INTO LEOPOLD STREET, RIGHT INTO WARWICK AVENUE, RIGHT INTO ALICE STREET, RIGHT INTO MARKET ROAD, LEFT INTO WEST STREET, LEFT INTO BROOK STREET, RIGHT INTO THEATRE LANE AND PROCEED TO RANK 82.

12.2 THEATRE LANE TO SETTLERS'S NURSES HOME (HUTCHINISON ROAD).

A. FROM THEATRE LANE (RANK 82)INTO DR PIXLEY KA SEME STREET WEST STREET THEN LEFT INTO JOSEPH NDULI STREET (RUSSELSTREET) PROCEED ALONG JOSEPH NDULI STREET THEN LEFT INTO JULIUS NYERERE AVE(WARWICK AVE).THEN LEFT INTO MARKET ROAD. RIGHT INTO KHUZIMPI SHEZI ROAD(WILLIAMS ROAD). TURN INTO TOMATO HALL TO PICK UP PASSENGERS. FROM TOMATO HALL IN MARKÈT ROAD TURN LEFT INTO DR PIXLEY KA SEME STREET. AT THE FIRST SET OF ROBOTS TURN RIGHT INTO KHUZIMPI SHEZI ROAD. PROCEED ALONG KHUZIMPI SHEZI ROAD INTO SYDENY ROAD PROCEED ALONG THIS ROAD AND TURN INTO FARIMOND ROAD. GO UP FARIMOND ROAD WHICH TURNS INTO HILLIER ROAD. AT THE STOP STREET TURN LEFT INTO BARTLE ROAD. THEN TURN RIGHT INTO DIRK UYS STREET. PROCEED ALONG THIS ROAD WHICH TURNS INTO HUTCHINSON ROAD INTO SETGTLER'S NURSES HOME. AT THIS POINT, MAKE A TURN AND RETURN. AS YOU GO DOWN HILLIER ROAD TURN LEFT AT THE ROBOTS INTO UMBILO ROAD. PROCEED ALONG UMBILO ROAD WHICH SPLITS INTO TWO FURTHER DOWN.TAKE THE MAPHALALA STREET, (GALE STREET) ROUTE AND PROCEED ALONG MAGWAZA MAPHALALA STREET INTO JULIUS NYERERE AVE (WARWICK AVE) PROCEED ALONG JULIUS NYERERE AVE AND AT THE SET OF ROBOT UNDER THE FREEWAY BRIDGES,TURN RIGHT INTO JOHANNES NKOSI STREET.PROCEED ALONG JOHANNES NKOSI STREET AND TURN RIGHT INTO SOLDIERS WAY .PROCEED ALONG SOLDIERS WAY AND TURN RIGHT INTO QUEEN STREET. PROCEED ALONG QUEEN STREET AND TURN RIGHT INTO JOSEPH NDULI STREET. AT THE SET OF ROBOTS TURN LEFT INTO JULIUS NYERERE AVE.PROCEED ALONG THIS ROAD INTO MARKET ROAD.AT THE SET OF ROBOTS TURN LEFT INTO DR PIXLEY KA SEME ROAD. AT THE FIRST SET OF ROBOTS, TURN LEFT AND BACK INTO THEATRE LANE.

12.3 FROM THEATRE LANE TO S.J SMITH HOSTEL (WEMA).

> FROM THEATRE ALNE (RANK 28) INTO DR PIXLEY KA SEME STREET(WEST STREET)THEN LEFT INTO JOSEPH NDULI STREET(RUSSEL STREET).PROCEED ALONG JOSEPH NDULI STREET THEN LEFT INTO JULIUS NYERERE AVE (WARWICK AVE).THEN LEFT INTO MARKET ROAD.RIGHT INTO KHUZIMPI SHEZI ROAD (WARWICK ROAD) TURN INTO TOMATO HALL TO PICK UP PASSENGERS.

FROM TOMATO HALL IN MARKET ROAD TURN LEFT INTO DR PIXLEY KA SEME ROAD.AT THE ROBOTS TURN RIGHT INTO KHUZIMPI SHEZI ROAD.PROCEED ALONG THIS ROAD INTO SYDNEY ROAD. TURN LEFT INTO SARNIA ROAD.PROCEED ALONG THIS ROUTE TO JOIN SOLOMON MAHLANGU DRIVE(EDWIN SWALES DRIVE M7E).AT THE FIRST SET OF ROBOTS TURN RIGHT INTO SOUTH COAST ROAD PROCEED ALONG SOUTH COAST ROAD INTO CLAIWOOD THEN INTO MOBENI ALONG SOUTH COAST ROAD YOU'LL COME TO AN ENGEN JABULA SERVICE STATION ON THE RIGHT. AT THIS POINT, MAKE A U TURN AND RETURN BACK.



REGION: ALL

#### 12.4 THEATRE LANE TO UMHLATHUZANA.

FROM THEATRE LANE (RANK 82 )INTO DR PIXLEY KA SEME STREET (WET STREET) THEN LEFT INTO JOSEPH NDULI STREET (RUSSEL STREET) PROCEED ALONG JOSEPH NDULI STREET THEN LEFT INTO JULIUS NYERERE AVE (WARWICK AVE). THEN LEFT INTO MARKET ROAD RIGHT INTO KHUZIMPI SHEZI ROAD (WILLIAMS ROAD) TURN INTO TOMATO HALL TO PICK UP PASSENGERS.

FROM TOMATO HALL IN MARKET ROAD TURN LEFT IN TO DR PIXLEY KA SEME ROAD. PROCEED ALONG THIS ROAD AND TURN RIGHT INTO PARK STREET. PROCEED ALONG PARK STREET AND TURN RIGT INTO THE CHIEF ALBERT LUTHULI SOUTHERN FREEWAY (M4) PROCEED ALONG THIS ROAD AND TAKE THE SOLOMON MAHLANGU DRIVE OFF RAMP. PROCEED ALONG THIS ROUTE TO JOIN SOLOMON MAHLANGU DRIVE (M7W). AT THE SET OF ROBOTS TURN LEFT INTO SOUTH COAST ROAD. PROCEED ALONG SOUTH COAST ROAD INTO CLAIRWOOD. WHEN IN CLAIRWOOD MAKE A U TURN AT THE INTERSECTION OF SOUTH COAST ROAD AND BLAMEY ROAD AND TURN BACK. PROCEED ALONG SOUTH COAST ROAD AND TURN LEFT INTO SEAWARD ROAD. PICK UP PASSENGERS AND PROCEED ALONG THIS ROAD WHICH TURNS INTO UMHLATUZANA ROAD. PROCEED ALONG UMHLATHUZANA ROAD AND TURN LEFT INTO HARDEN ROAD. PROCEED ALONG THIS ROAD INTO THE SEAVIEW INDUSTRIAL AREA. THE ROAD WINDS BACK INTO UMHLATHUZANA ROAD. PROCEED TO DROP OFF PASSENGERS AT CO, POUND ROAD AND RETURN TO CONTINUE ALONG THIS ROUTE TOWARDS DEEPDALED ROAD AT DEEPDALE ROAD MAKE A U TURN AND RETURN BACK.

12.5 FROM THEATRE LANE (RANK 82)INTO DR PIXLEY KA SEME STREET(WEST STREET) THEN LEFT INTO JOSEPH NDULI STREET(RUSSEL STREET). PROCEED ALONG JOSEPH NDULI STREET THEN LEFT INTO JULIUS NYERERE AVE (WARWICK AVE)THEN LEFT INTO MARKET ROAD. RIGHT INTO KHUZIMPI SHEZI ROAD (WILLIAMS ROAD). TURN INTO TOMATO HALL TO PICK UP PASSENGERS.

FROM TOMATO HALL IN MARKET ROAD TURN LEFT INTO DR PIXLEY KA SEME ROAD. TURN RIGHT INTO KHUZIMPI SHEZI ROAD. AT THE SECOND SET OF ROBOTS TURN RIGHT AND PROCEED TOWARDS MARGARET MNCADI AVENUE. AT THE ROBOTS UNDER THE M4 SOUTHERN FREEWAY TURN RIGHT INTO MAYDON ROAD. PROCEED ALONG THIS ROAD AND AT THE SPLIT JUNCTION PROCEED ALONG JOHNSTONE ROAD AND TURN RIGHT INTO CRABTREE ROAD. PROCEED ALONG THIS ROAD AND AT THE INTERSECTION OF SOUTH COAST ROAD A ND SOLOMON MAHLANGU DRIVE TURN RIGHT AND RETURN.



LGKZNG13-2017-JUL REGION: ALL

1) Application Number: APP0090203

Applicant: NJ SHABALALA
 ID NO. 5409040691089

Association: DUNDEE TRANSPORT ASSOCIATION

5) Existing Licence Holder: NOT APPLICABLE ID NO. NOT APPLICABLE

7) Type of application: NEW OPERATING LICENCE

9) Vehicle Type: MINIBUS

1) Type of application. NEW OPERATING LICEN

11) Region: UMZINYATHI

2) Gazette Number: LGKZNG13-2017-JUL

4) Applicant Address: P O BOX 1264 DUNDEE KWA-ZULU NATAL 3000

6) Existing Licence Holder Address: NOT APPLICABLE

8) Operating Licence Number: NOTAVAILABLE

**10)** 1 X 15 (SEATED) + 0 (STANDING)

- 12.1 FROM DUNDEE TAXI RANK TURN RIGHT INTO SMITH STREET, PROCEED ALONG SMITH STREET, TURN RIGHT INTO VICTORIA STREET (R68), TURN RIGHT INTO HAJEE JAMAL STREET, PROCEED ALONG HAJEE JAMAL STREET, AND TURN RIGHT INTO PEACEVALE, OFFLOAD AND LOAD. PROCEED WITH HAJEE JAMAL STREET INTO FORESTDALE, OFFLOAD, LOAD. FROM FORESTDALE TURN RIGHT INTO COMMERCIAL STREET, PROCEED ALONG COMMERCIAL STREET STRAIGHT INTO WILSON STREET, PROCEED ALONG WILSON STREET, TURN RIGHT INTO VICTORIA STREET (R68), PROCEED ALONG VICTORIA STREET (R68), AND TURN LEFT INTO TAXI RANK.
- 12.2 9.5. PEACEVALE / FORESTDALE.

FROM DUNDEE TAXI RANK TURN RIGHT INTO SMITH STREET, PROCEED ALONG SMITH STREET, TURN LEFT INTO VICTORIA STREET (R68), TURN LEFT INTO BROWNING STREET, AND PROCEED ALONG BROWNING STREET STRAIGHT INTO MPATI ROAD, OFFLOAD, LOAD. FROM MPATI ROAD TURN RIGHT INTO UNION STREET, PROCEED ALONG UNION STREET, TURN LEFT INTO KARL LANDMAN STREET TO PICK N PAY CENTRE, OFFLOAD, LOAD. PROCEED ALONG KARL LANDMAN STREET, TURN LEFT INTO BEACONSFIELD STREET TO SPAR, OFFLOAD, LOAD.

12.3 FROM DUNDEE TAXI RANK TURN RIGHT INTO SMITH STREET, PROCEED ALONG SMITH STREET, TURN RIGHT INTO VICTORIA STREET (R68), PROCEED ALONG VICTORIA STREET (R68), FOLLOW R68/R33, TURN RIGHT INTO R68, FOLLOW R68 TO NQUTHU, PROCEED ALONG R68 TO BABANANGO, FOLLOW R68 UP TO R34, TURN RIGHT INTO R34, FOLLOW R34 TO MELMOTH, FOLLOW R34 TO NKWALENI, TURN LEFT TOWARDS EMPANGENI (R34), PROCEED ALONG R34 TO EMPANGENI, STRAIGHT INTO MAIN ROAD, TURN RIGHT INTO WEIGHTMAN STREET TAXI RANK, OFFLOAD, LOAD AND RETURN ALONG THE FORWARD ROUTE IN REVERSE.

#### ALTERNATIVE

FROM DUNDEE TAXI RANK TURN RIGHT INTO SMITH STREET, PROCEED ALONG SMITH STREET, TURN LEFT INTO VICTORIA STREET (R68), PROCEED ALONG VICTORIA STREET (R68), FOLLOW R68/R33 TO VRYHEID, TURN RIGHT INTO VRYHEID BYPASS (R34) PROCEED ALONG R34 TOWARDS ULUNDI (R34), INTO R66, AND PROCEED TO ULUNDI TAXI RANK, OFFLOAD ONLY. FROM ULUNDI TAXI RANK RETURN TO R34, FOLLOW R34 TO MELMOTH, FOLLOW R34 TO NKWALENI, TURN LEFT TOWARDS EMPANGENI (R34), PROCEED ALONG R34 TO EMPANGENI STRAIGHT INTO MAIN ROAD, TURN RIGHT INTO WEIGHTMAN STREET TAXI RANK, OFFLOAD, LOAD AND RETURN ALONG THE FORWARD ROUTE IN REVERSE.

- 12.4 FROM DUNDEE TAXI RANK TURN RIGHT INTO SMITH STREET, PROCEED ALONG SMITH STREET, TURN RIGHT INTO VICTORIA STREET (R68), AND TURN RIGHT INTO STRATHMORE, OFFLOAD, LOAD AND RETURN ALONG FORWARD ROUTE IN REVERSE.
- 12.5 FROM DUNDEE TAXI RANK TURN RIGHT INTO SMITH STREET, PROCEED ALONG SMITH STREET, PROCEED ALONG SMITH STREET, TURN RIGHT INTO VICTORIA STREET (R68), TURN LEFT INTO CORPORATION STREET, PROCEED STRAIGHT INTO DUNDEE HOSPITAL, OFFLOAD, LOAD AND RETURN ALONG FORWARD ROUTE IN REVERSE.



LGKZNG13-2017-JUL

**REGION: ALL** 

- 12.6 FROM DUNDEE TAXI RANK TURN RIGHT INTO SMITH STREET, PROCEED ALONG SMITH STREET, TURN RIGHT INTO VICTORIA STREET (R68), PROCEED ALONG VICTORIA STREET (R68), TURN RIGHT INTO KARL LANDMAN STREET, PROCEED ALONG KARL LANDMAN, FOLLOW R68 TURN RIGHT INTO R621 PROCEED ALONG R621 TO HATTINGSPRUIT, FOLLOW R621 TO DANNHAUSER, FOLLOW R621 TO N11, TURN RIGHT INTO N11, FOLLOW N11 TO NEWCASTLE OFF RAMP, LEFT TO NEWCASTLE (ALLEN STREET), PROCEED ALONG ALLEN STREET TURN LEFT INTO TERMINUS STREET, PROCEED ALONG TERMINUS STREET, TURN RIGHT INTO NEWCASTLE TAXI RANK, OFFLOAD, LOAD AND RETURN ALONG THE FORWARD ROUTE IN REVERSE.
- DUNDEE-POMEROY (VIA HELPMEKAAR) FROM DUNDEE TAXI RANK TURN RIGHT INTO SMITH STREET, PROCEED ALONG SMITH STREET, TURN RIGHT INTO VICTORIA STREET (R68), PROCEED ALONG VICTORIA STREET, LEFT INTO WILSON STREET (R33), PROCEED ALONG WILSON STREET, FOLLOW R33 TO HELPMEKAAR, FOLLOW R33 TO POMEROY, TURN INTO SHEPSTONE STREET, PROCEED ALONG SHEPSTONE STREET, TURN LEFT INTO POMEROY TAXI RANK AND RETURN ALONG THE FORWARD ROUTE IN REVERSE.
- 12.8 DUNDEE DANNHAUSER FROM DUNDEE TAXI RANK TURN RIGHT INTO SMITH STREET, PROCEED ALONG SMITH STREET, TURN RIGHT INTO VICTORIA STREET (R68), PROCEED ALONG VICTORIA STREET (R68), TURN INTO KARL LANDMAN, PROCEED ALONG KARL LANDMAN STREET, FOLLOW R68 TURN RIGHT INTO R621, PROCEED ALONG R621 TO HATTINGSPRUIT, FOLLOW R621 TO DANNHAUSER, ACROSS THE BRIDGE INTO DANNHAUSER, TURN LEFT INTO MAIN STREET (R204) AND PROCEED TO DANNHAUSER TAXI RANK, OFF LOAD AND RETURN ALONG THE FORWARD ROUTE IN REVERSE.
- 12.9 FROM DUNDEE TAXI RANK TURN RIGHT INTO SMITH STREET, PROCEED ALONG SMITH STREET, TURN RIGHT INTO VICTORIA STREET (R68), PROCEED ALONG VICTORIA STREET (R68), FOLLOW R68/R33, TURN RIGHT INTO R68 FOLLOW R68 TO NQUTHU, TURN RIGHT AT NQUTHU (R68), RIGHT INTO P50/3, PROCEED ALONG P50/3 TO NKANDLA TAXI RANK, OFFLOAD, LOAD, AND RETURN ALONG THE FORWARD ROUTE IN REVERSE.
- 12.10 DUNDEE TO LADYSMITH: FROM DUNDEE TAXI RANK TURN RIGHT INTO SMITH STREET, PROCEED ALONG SMITH STREET, TURN RIGHT INTO VICTORIA STREET (R68), PROCEED ALONG VICTORIA STREET (R68), TURN RIGHT INTO KARL LANDMAN STREET, PROCEED ALONG KARL LANDMAN STREET, TURN LEFT INTO R614, PROCEED ALONG R614, TURN LEFT INTO R602, PROCEED ALONG R602, TURN LEFT INTO N11, FOLLOW N11 TO LADYSMITH, PROCEED ALONG N11 STRAIGHT TO NEWCASTLE ROAD, PROCEED ALONG NEWCASTLE ROAD, TURN LEFT INTO WILLIS STREET, PROCEED WILLIS STREET, TURN RIGHT INTO ILLING STREET TAXI RANK, OFFLOAD ONLY. PROCEED ALONG ILLING STREET, TURN RIGHT INTO ALFRED STREET, TURN LEFT INTO CROWSHAW ROAD, PROCEED ALONG CROWSHAW ROAD, STRAIGHT INTO LYELL ROAD, PROCEED ALONG LYELL ROAD, AND TURN LEFT INTO LADYSMITH TAXI RANK, OFFLOAD, LOAD AND RETURN ALONG THE FORWARD ROUTE IN REVERSE
- 12.11 | ALTERNATIVE ROUTE/S

FROM DUNDEE TAXI RANK TURN RIGHT INTO SMITH STREET, PROCEED ALONG SMITH STREET, TURN RIGHT INTO VICTORIA STREET (R68), PROCEED ALONG VICTORIA STREET (R68), TURN RIGHT INTO KARL LANDMAN STREET, PROCEED ALONG KARL LANDMAN, TURN LEFT INTO R614, PROCEED ALONG R614, TURN LEFT INTO R602, FOLLOW R602 TO WASBANK, FOLLOW R602 TO WESSESNEK, FOLLOW R602 TO ELANDSLAAGTE, PROCEED ALONG R602, TURN LEFT INTO N11, FOLLOW N11 TO LADYSMITH, TURN LEFT INTO P32, TURN RIGHT INTO P325, PROCEED TO P544, PROCEED TO COLENSO. BYPASSING COLENSO, TURN LEFT INTO R103, PROCEED TO FRERE, TURN LEFT INTO N3, PROCEED WITH N3 TO PIETERMARITZBURG, TURN RIGHT AT BHAMBATHA (GREYTOWN ROAD) INTO CHURCH STREET, TURN LEFT INTO MASUKWANA (EAST STREET), TURN RIGHT INTO JABU NDLOVU (LOOP STREET), TURN RIGHT INTO BOSHOFF STREET, TURN LEFT INTO PIET-MARITZ STREET, TURN LEFT INTO PINE STREET TO CHURCH STREET TERMINAL NO1 (CHURCH/ PINE) (KPC0031) NEW GREYTOWN ROAD LEFT INTO BHAMBATHA (GREYTOWN ROAD) INTO CHURCH STREET, LEFT INTO MASUKWANA (EAST STREET), RIGHT INTO JABU NDLOVU (LOOP) STREET, RIGHT INTO BOSHOFF STREET, LEFT INTO PIET- MARITZ STREET, LEFT INTO PINE STREET, TO CHURCH STREET TERMINAL NO1 (CHURCH / PINE) (KPC0031), AND RETURN INTO CHURCH STREET, LEFT INTO WEST STREET, RIGHT INTO BERG STREET, RIGHT INTO EAST STREET, LEFT INTO CHURCH STREET BECOMING OLD GREYTOWN ROAD AND PROCEED ALONG THE REMAINDER OF THE FORWARD ROUTE IN REVERSE.



LGKZNG13-2017-JUL REGION: ALL

#### **12.12** DUNDEE TO JOHANNESBURG:

ALTERNATIVE ROUTE 1: FROM DUNDEE TAXI RANK TURN PROCEED AS PER ROUTE ABOVE UP TO N3 AT HEIDELBERG, FOLLOW N3 TO JOHANNESBURG, TURN RIGHT INTO M2, PROCEED WITH M2 OFFRAMP INTO SIEMERT ROAD (M31), PROCEED WITH SIEMERT ROAD, INTO END STREET, PROCEED WITH END STREET OFFRAMP INTO ANDERSON STREET, PROCEED WITH ANDERSON STREET, TURN RIGHT INTO NUGGET STREET, TURN LEFT INTO COMMISSIONER STREET (R24), TURN RIGHT INTO RISSIK STREET (M9), TURN RIGHT INTO DE VILLIERS STREET, TURN LEFT INTO WANDERERS STREET, TURN LEFT INTO NOORD STREET (JOHANNESBURG RAILWAY TAXI RANK), OFFLOAD, LOAD AND RETURN ALONG THE FORWARD ROUTE IN REVERSE.

ALTERNATIVE ROUTE 2: FROM DUNDEE TAXI RANK PROCEED AS PER ROUTE ABOVE UP TO N3 AT HEIDELBERG. AT HEIDELBERG TURN RIGHT INTO N3 TOWARDS JOHANNESBURG, FOLLOW N3 TO JOHANNESBURG, TURN RIGHT INTO M2, PROCEED WITH M2 OFFRAMP INTO SIEMERT ROAD (M31), PROCEED WITH SIEMERT ROAD, INTO END STREET, INTO ANDERSON STREET, TURN RIGHT INTO NUGGET STREET, TURN RIGHT INTO COMMISSIONER STREET (R24), TURN RIGHT INTO RISK STREET (M9), TURN RIGHT INTO DE VILLIERS STREET, TURN LEFT WANDERERS STREET, TURN LEFT INTO NOORD STREET (JOHANNESBURG RAILWAY STATION TAXI RANK), OFFLOAD, LOAD AND RETURN ALONG FORWARD ROUTE REVERSE.

12.13 DUNDEE TO GERMISTON ALTERNATIVE 1 FROM DUNDEE TAXI RANK TURN RIGHT INTO SMITH STREET, PROCEED ALONG SMITH STREET, TURN RIGHT INTO VICTORIA STREET (R68), PROCEED ALONG VICTORIA STREET (R68), TURN RIGHT INTO KARL LANDMAN STREET, PROCEED ALONG KARL LANDMAN STREET (R68), FOLLOW R68, TURN RIGHT INTO R621, FOLLOW TO N11 TO HATTINGSPRUIT, FOLLOW R621 TO DANNHAUSER, FOLLOW R621 TO N11, TURN RIGHT INTO N11, FOLLOW N11 TO NEWCASTLE, PROCEED THOUGH NEWCASTLE TURN LEFT INTO R34 TOWARD (MEMEL), PROCEED ALONG R34 TO MEMEL, FOLLOW R34 TO VREDE, FOLLOW R34 TO CORNELIA (R103), FOLLOW R103, FOLLOW R103 TO VILLIERS, PROCEED ALONG R103 AND TURN RIGHT INTO N3, FOLLOW N3 TO HEIDELBERG, PROCEED AND ALONG N3 TO VOSLOORUS, PROCEED WITH N3 OFF RAMP INTO BARRY MARAIS ROAD (R21/MET43), PROCEED TO BOKSBURG/VOSLOORUS TAXI RANK PROCEED ALONG BARRY MARAIS ROAD (R21/MET 43) ON RAMP, INTO N3, PROCEED WITH N3, TO N17 OFF RAMP INTO OLIVIER ROAD (M53), PROCEED WITH M53 TO GERMISTON RAILWAY STATION TAXI RANK, OFFLOAD, LOAD AND RETURN ALONG THE FORWARD ROUTE IN REVERSE.

ALTERNATIVE FROM DUNDEE TAXI RANK PROCEED AS PER ROUTE 14.1 ABOVE UP TO NEWCASTLE. BYPASS NEWCASTLE AND PROCEED ALONG N11 TO VOLKSRUS INTO LAINGSNEK STREET, PROCEED ALONG LAINGSNEK STREET, TURN LEFT INTO JOUBERT STREET, PROCEED ALONG JOUBERT STREET, TURN RIGHT INTO DAN PIENAAR STREET (R543), PROCEED ALONG DAN PIENAAR STREET, TURN RIGHT INTO R23, FOLLOW R23 TO STANDERTON (BOTHA STREET), PROCEED ALONG BOTHA STREET, TURN LEFT INTO LOMBAARD STREET, PROCEED ALONG LOMBAARD STREET, TURN LEFT INTO KROG STREET, PROCEED ALONG KROG STREET, EXIT STANDERTON ON R23, FOLLOW R23 PAST GREYLINGSTAD, FOLLOW R23 PAST BALFOUR, FOLLOW R23 TO HEIDELBERG, AT HEIDELBERG TURN RIGHT INTO N3 TOWARDS JOHANNESBURG, FOLLOW N3 TO VOSLOORUS, PROCEED WITH N3 OFF RAMP INTO BARRY MARAIS ROAD (R21/MET43), PROCEED TO BOKSBURG/VOKSLOORUS TAXI RANK, PROCEED ALONG BARRY MARAIS ROAD (R21/MET43), ONRAMP INTO N3, PROCEED WITH N3 TO N17 INTERCHANGE, PROCEED WITH N3 RIGHT TO GERMISTON (N17 EAST), PROCEED WITH N17 OFF RAMP INTO OLIVIER ROAD (M53), PROCEED WITH M53 TO GERMISTON RAILWAY STATION TAXI RANK, OFFLOAD, LOAD AND RETURN ALONG THE FORWARD ROUTE IN REVERSE.

#### 12.14 ALTERANTIVE 1

FROM DUNDEE TAXI RANK TURN RIGHT INTO SMITH STREET, PROCEED ALONG SMITH STREET, TURN RIGHT INTO VICTORIA STREET (R68), PROCEED ALONG VICTORIA STREET (R68), TURN RIGHT INTO KARL LANDMAN STREET, PROCEED ALONG KARL LANDMAN STREET, FOLLOW R68 TURN RIGHT INTO R621 PROCEED ALONG R621 TO HATTINGSPRUIT, FOLLOW R621 TO DANNHAUSER, FOLLOW R621, TURN RIGHT INTO P38, PROCEED ALONG P38 TO ANNIEVILLE, KWAMDAKANE TAXI RANK, OFFLOAD, LOAD AND RETURN ALONG THE FORWARD ROUTE IN REVERSE.

CONDITIONS: NO PICK UP ALLOWED AT ANNIVILLE AS PER THE INSTRUCTION OF DUNDEE TAXI ASSOCIATION.

#### ALTERNATIVE 2

FROM DUNDEE TAXI RANK TURN RIGHT INTO SMITH STREET, PROCEED ALONG SMITH STREET, TURN RIGHT INTO VICTORIA STREET (R68), PROCEED ALONG VICTORIA STREET (R68), TURN LEFT INTO BROWNING STREET, PROCEED ALONG BROWNING STREET, TURN RIGHT INTO UNION STREET, PROCEED ALONG UNION STREET, TURN LEFT INTO ARGYLL STREET, PROCEED ALONG ARGYLL STREET TO P272 FOLLOW P272 TO ANNIEVILLE, KWAMDAKANE TAXI RANK, OFFLOAD, LOAD AND RETURN ALONG FORWARD ROUTE IN REVERSE.



REGION: ALL

12.15 DUNDEE TO SITHEMBILE TOWNSHIP, GLENCOE FROM DUNDEE TAXI RANK TURN RIGHT INTO SMITH STREET, PROCEED ALONG SMITH STREET, TURN RIGHT INTO VICTORIA STREET (R68), PROCEED ALONG VICTORIA STREET (R68), TURN RIGHT INTO KARL LANDMAN STREET, PROCEED ALONG KARL LANDMAN STREET, TURN LEFT INTO R614, PROCEED ALONG R614 INTO GLENCOE, TURN LEFT INTO BIGGAR STREET OR UITHOEK STREET, ACROSS MAIN STREET TO SITHEMBILE, OFFLOAD, LOAD AND RETURN ALONG THE FORWARD ROUTE IN REVERSE.

#### 12.16 DUNDEE - DURBAN ALTERNATIVE ROUTE

FROM DUNDEE TAXI RANK FOLLOW ROUTE UP TO THE N3, PROCEED WITH N3 TO CATO RIDGE, ALONG N3 OFF RAMP INTO M13, PROCEED WITH OLD MAIN ROAD (M31), TURN RIGHT INTO MOODLE STREET PINETOWN, AND OFFLOAD ONLY. PROCEED WITH MOODLE STREET, TURN RIGHT INTO OLD MAIN ROAD M31, PROCEED WITH OLD MAIN ROAD, TURN RIGHT INTO STAPPLETON ROAD (M5) PROCEED WITH STAPPLETON ROAD (M5), TURN LEFT INTO J. S. MARWICK HIGHWAY (M13), PROCEED WITH J. S. MARWICK HIGHWAY (M13) ONRAMP, INTO N3, PROCEED WITH N3 OFFRAMP INTO OLD DUTCH ROAD (M13), PROCEED WITH OLD DUTCH ROAD STRAIGHT INTO ALICE STREET, OFFLOAD ONLY AT YMCA. PROCEED WITH ALICE STREET (M4) TURN LEFT INTO ALBERT STREET, THEN UMGENI ROAD, TURN LEFT INTO CRABBLE STREET, TURN LEFT INTO OSBORNE STREET, OFFLOAD AND LOAD AND RETURN AS PER RETURN ROUTE BELOW AND THE REMAINDER OF THE FORWARD ROUTE IN REVERSE.

#### ALTERNATIVE ROUTE

FROM DUNDEE TAXI RANK FOLLOW THE SAME ROUTE UP TO POMEROY, PROCEED TO TUGELA FERRY, PROCEED TO KEATS DRIFT, PROCEED TO GREYTOWN, PROCEED TO NEW HANOVER, AND PROCEED TO PIETERMARITZBURG, ENTERING ALONG NEW GREYTOWN ROAD, PROCEED WITH NEW GREYTOWN ROAD TO ONRAMP TO N3, PROCEED WITH N3, BYPASS CATO RIDGE, PROCEED ALONG N3- OFF RAMP INTO M13, LEFT INTO OLD MAIN ROAD (M31), PROCEED WITH OLD MAIN ROAD (M31), TURN RIGHT INTO MODDLE STREET PINETOWN, OFFLOAD ONLY. PROCEED WITH MOODLE STREET, TURN RIGHT INTO OLD MAID ROAD (M31), PROCEED WITH OLD MAIN ROAD M31, TURN RIGHT INTO STAPPLETON ROAD (M5) PROCEED WITH STAPPLETON ROAD (M5), TURN LEFT INTO J. S. MARWICK HIGHWAY (M13), PROCEED WITH J. S. MARWICK HIGHWAY (M13), PROCEED WITH N3 OFFRAMP INTO OLD DUTCH ROAD (M13), PROCEED WITH OLD DUTCH ROAD STRAIGHT INTO ALICE STREET, OFFLOAD ONLY AT YMCA. PROCEED WITH ALICE STREET (M4) TURN LEFT INTO ALBERT STREET, THEN INTO UMGENI ROAD, TURN LEFT INTO CRABBLE STREET, TURN LEFT INTO OSBORNE STREET TO OSBORNE TAXI RANK, OFFLOAD AND LOAD AND RETURN AS PER RETURN ROUTE AND THE REMAINDER OF THE FORWARD ROUTE IN REVERSE.

CONDITIONS/RESTRICTIONS NO PICKING UP OF PASSENGERS IS ALLOWED ON THE FORWARD JOURNEY, NO SETTING DOWN OF PASSENGERS IS PERMITTED ON THE RETURN JOURNEY BETWEEN DUNDEE AND DURBAN.

RETURN ROUTE FROM DURBAN TO DUNDEE FROM OSBOURNE STREET TAXI RANK INTO FIRST AVENUE JOIN EPSON ROAD, UMGENI ROAD INTO LEOPOLD STREET, CANONGATE ROAD, INTO THE WESTERN FREEWAY (N3) AND PROCEED ALONG N3 AND THE REMAINDER OF THE FORWARD ROUTE IN REVERSE.

#### 12.17 2. DUNDEE TO RORKE DRIFT (VIA BON DOU/DE WAAL).

FROM DUNDEE TAXI RANK TURN RIGHT INTO SMITH STREET, PROCEED ALONG SMITH STREET, TURN RIGHT INTO VICTORIA STREET (R68), PROCEED ALONG VICTORIA STREET (R68), TURN LEFT INTO WILSON STREET (R33), PROCEED ALONG WILSON STREET, FOLLOW R33, TURN LEFT INTO P190 (VIA BON DOU) PROCEED ALONG P190 TO RORKE DRIFT, SHIYANE MISSION, OFF LOAD, LOAD AND RETURN ALONG THE FORWARD ROUTE IN REVERSAL.

#### 3. DUNDEE - POMEROY (VIA HELPMEKAAR).

FROM DUNDEE TAXI RANK TURN RIGHT INTO SMITH STREET, PROCEED ALONG SMITH STREET, TURN RIGHT INTO VICTORIA STREET (R68), PROCEED ALONG VICTORIA STREET, LEFT INTO WILSON STREET (R33), PROCEED ALONG WILSON STREET, FOLLOW R33 TO HELPMEKAAR, FOLLOW R33 TO POMEROY, TURN INTO SHEPSTONE STREET, PROCEED ALONG SHEPSTONE STREET, TURN LEFT INTO POMEROY TAXI RANK AND RETURN ALONG THE FORWARD ROUTE IN REVERSE.



LGKZNG13-2017-JUL

**REGION: ALL** 

12.18 FROM DUNDEE TAXI RANK TURN RIGHT INTO SMITH STREET, PROCEED ALONG SMITH STREET, TURN LEFT INTO VICTORIA STREET (R68), PROCEED WITH R68/33 BECOMING R33, PROCEED WITH R33(P34-3) TO VRYHEID TOWN STRAIGHT INTO CHURCH STREET, TURN RIGHT INTO VRYHEID TAXI RANK, OFFLOAD ONLY. FROM VRYHEID TAXI RANK TURN LEFT INTO CHURCH STREET, PROCEED ALONG CHURCH STREET STRAIGHT INTO STRETCH CRESCENT, TURN LEFT INTO RAILWAY STATION TAXI RANK, AND OFFLOAD ONLY. FROM RAILWAY STATION TAXI RANK TURN RIGHT INTO STRECH CRESCENT, PROCEED INTO CHURCH STREET, TURN RIGHT INTO VRYHEID TAXI RANK, LOAD ONLY AND RETURN ALONG CHURCH STREET, INTO R33 AND PROCEED ALONG THE REMAINDER OF THE FORWARD ROUTE IN REVERSE

12.19 FROM DUNDEE TAXI RANK TURN RIGHT INTO SMITH STREET, PROCEED ALONG SMITH STREET, PROCEED ALONG SMITH STREET, TURN RIGHT INTO VICTORIA STREET (R68), TURN LEFT INTO CONRHILL STREET, AND PROCEED ALONG CORNHILL STREET STRAIGHT INTO SIBONGILE. OFFLOAD, LOAD AND RETURN ALONG THE FORWARD ROUTE IN REVERSE.



**REGION: ALL** 

**Application Number: APP0090213** 

Applicant: SN BIYELA ID NO. 8401305681084

Association: KWAMNYANDU TAXI OWNERS

ASSOCIATION

Existing Licence Holder: J BIYELA

**ID NO.** 5303035571085

Gazette Number: LGKZNG13-2017-JUL 2)

4) Applicant Address: 2109 AMATHONSI GROVE **UMLAZI** 4066

**Existing Licence Holder Address:** 

Q 630 UMI AZ **UMLAZI KWA-ZULU NATAL** 

Type of application: DECEASED TRANSFER AND NEW 8) 7) OPERATING LICENCE

Vehicle Type: MINIBUS TAXI

1 X 9-16 (SEATED) + 0 (STANDING)

Operating Licence Number: LKNKZN017364

11) Region: NINGIZMU 2

APPROVED ROUTES 12.1

KWAMNYANDU TAXI OWNERS ASSOCIATION

1. FROM Z RANK, JOIN SPINAL ROAD, TURN RIGHT INTO SIMELNANE ROAD, TURN RIGHT INTO DINIZULU GROVE, TURN RIGHT INTO BHUBESI PLACE AA, TURN RIGHT INTO NGWENYA GROVE, TURN RIGHT INTO BOYI SIMELANE AVENUE, LEFT INTO MUGABE ROAD, LEFT INTO SOUTH SPINAL ROAD AND PROCEED AS PER ROUTE 5.

12.2

2. FROM Z RANK, JOIN SOUTH SPINAL ROAD, TURN RIGHT INTO CHICAGO CRESCENT AA AND RETURN RIGHT INTO SOUTH SPINAL ROAD TO CC SECTION, SOUTH SPINAL ROAD, TURN INTO BHAMBATHA STREET, TURN INTO SHAKA CIRCLE (BB). TURN RIGHT INTO BHAMBATHA STREET, TURN LEFT INTO JEQE LN, TURN RIGHT INTO MAFUKUZELA STREET, TURN LEFT INTO MSQHOBOZA CRESCENT, TURN LEFT INTO MNYANDU ROAD, TURN RIGHT INTO NANDI ROAD, LEFT INTO MAFUKUZELA STREET, RIGHT INTO JEQE LN, LEFT INTO SOUTH SPINAL ROAD AND PROCEED AND PROCEED AS PER ROUTE 5.

12.3 ROUTE 3

3. FROM Z RANK JOIN ROAD 2403 TO PHASE 4.5.6.7.8, LEFT INTO ROAD 2456 INTO ROAD 2474 AND RETURN ALONG ROAD 2456, RIGHT INTO ROAD 2403, RIGHT INTO 107159, RIGHT INTO SOUTH SPINAL ROAD, TURN INTO (MR60), UMBUMBULU ROAD TO Y SECTION PHILANI AREA AND RETURN, TURN LEFT INTO MR60, RIGHT INTO ROAD 2103 U SECTION, TURN LEFT INTO ROAD2108, RIGHT INTO MAYIBUYE DRIVE, TURN LEFT INTO GUM TREE CRESCENT, JOIN MAYIBUYE DRIVE AND PROCEED AS PER ROUTE 5.

12 4 ROUTE 4

> 4. FROM Z RANK JOIN MKHIWANE STREET, LEFT INTO MAYIBUYE DRIVE, TURN RIGHT INTO ROAD 1603, TURN RIGHT INTO UMDLEBE ROAD, RIGHT INTO BANANA ROAD, LEFT JOIN UMDLEBE ROAD, RIGHT INTO ROAD 1603 INTO ROAD 1703, 1702, UNIT 17, TURN RIGHT, JOIN MANGOSUTHU HIGHWAY AND PROCEED AS PER ROUTE 5.



**REGION: ALL** 

#### 12.5 ROUTE 5

5.1. FROM Z RANK, JOIN SOUTH SPINAL ROAD, LEFT INTO ROAD 2631 INTO KING SENZANGAKHONA CLOSE AND RETURN RIGHT INTO SOUTH SPINAL ROAD, TURN RIGHT INTO ROAD 2403, INTO MAYIBUYE STREET, TURN LEFT INTO PHAMBILI ROAD, P SECTION, TURN RIGHT INTO MAYIBUYE DRIVE, TURN LEFT INTO ROAD 421 AND JOIN MANGOSUTHU HIGHWAY, V ROBOT, PASS EZIMBUZINI, PASS MSHIYENI HOSPITAL, PASS REUNION, JOIN M30, JOIN M4 FREEWAY TO DURBAN INTO WEST STREET TO POINT ROAD, TURN LEFT INTO FIELD STREET, TURN LEFT INTO PINE STREET, ALONG KINGSGATE TO MARKET, TO RANK 101/50 AND RETURN ALONG THE SAME ROUTE IN REVERSE.

- 5.2. FROM Z RANK JOIN MKHIWANE STREET, LEFT INTO MAYIBUYE DRIVE, TURN RIGHT INTO ROAD 1603, INTO EPHRAIM MDALA INTO MAPHUMULO ROAD, RIGHT INTO MANGOSUTHU HIGHWAY TO SOUTH COAST ROAD PASS WEMA, MOBENI, CLAIRWOOD, LEFT INTO EDWIN SWALES VC DRIVE RIGHT INTO SARNIA ROAD, INTO UMBILO ROAD, RIGHT INTO BEREA ROAD, LEFT INTO WARWICK AVENUE, RIGHT INTO ALICE STREET, RIGHT INTO MARKET ROAD AND PROCEED TO MARKET RANK 101/50, AND RETURN.
- 5.3. FROM MANGOSUTHU HIGHWAY, RIGHT INTO ROAD NO. 12
  AND PROCEED TURNING LEFT INTO EZIMBUZINI TAXI RANK
  OR PROCEED JOINING OLD SOUTH COAST ROAD, RIGHT INTO
  SOUTH COAST ROAD, PROCEED TO JOIN M4 INKOSI ALBERT
  LUTHULI FREEWAY AND PROCEED TO RANK 101/50.
- 5.4. FROM MANGOSUTHU HIGHWAY TURN LEFT INTO OFF RAMP TO MSHIYENI HOSPITAL AND TURNING LEFT INTO AN ON RAMP TO MANGOSUTHU HIGHWAY INTO SOUTH COAST ROAD AND PROCEED TO THE M4 (INKOSI ALBERT LUTHULI FREEWAY).LEFT INTO MOORE ROAD OFF RAMP INTO WARWICK AVENUE, RIGHT INTO ALICE STREET, RIGHT INTO MARKET ROAD AND PROCEED TO RANK 101/50 ON MARKET ROAD.

OR

- 5.5. FROM M4 RIGHT INTO WEST STREET INTO POINT ROAD, RIGHT INTO BAY TERRACE, RIGHT INTO STANGER STREET, LEFT INTO ORDNANCE ROAD, INTO LEOPARD STREET, INTO WARWICK AVENUE, RIGHT INTO ALICE STREET, RIGHT INTO MARKET ROAD AND PROCEED TO RANK 101/50 ON MARKET ROAD AND RETURN SUBSTANTIALLY ALONG THE SAME ROUTE IN REVERSE.
- 5.6. FROM M4 LEFT INTO MOORE ROAD OFF RAMP INTO WARWICK AVENUE, RIGHT INTO ALICE STREET, RIGHT INTO GREY STREET, RIGHT INTO QUEEN STREET AND PROCEED TO RANK ON QUEEN OUTSIDE THE CATHEDRAL, RANK 101 AND RETURN SUBSTANTIALLY ALONG THE SAME ROUTE IN REVERSE.

## MUNICIPAL NOTICES • MUNISIPALE KENNISGEWINGS

#### **MUNICIPAL NOTICE 106 OF 2017**

#### **UMVOTI MUNICIPALITY**

### **ASSESSMENT OF RATES 2017/2018**

Notice is hereby given in accordance with section 24 of the Municipal Finance Management Act, Act 56 of 2003 read together with section 75A of the Municipal Systems Act, act 32 of 2000 and section 14 of the Municipal Property Rates Act, Act 6 of 2004 as amended that council by resolution has assessed and approved the Rates and Tariffs as follows:

## <u>UMVOTI MUNICIPALITY : RATE TARIFFS FOR</u> 2017/2018 FINANCIAL YEAR

ZOTT ZOTO TIMINOME TEXAS						
<u>Number</u>	<u>Category of Property</u>	Cents in the Rand				
		<u>Value</u>				
1	Residential	1.64(ONE POINT SIX				
		FOUR)				
2	Sectional Title	1.64(ONE POINT SIX				
	Residential	FOUR)				
3	Commercial	2.42 (TWO POINT				
		TWO FOUR)				
4	Industrial	1.64(ONE POINT SIX				
		FOUR)				
5 All agricultural		0.41(ZERO POINT				
		FOUR ONE)				
6	Communal Property	0.41(ZERO POINT				
		FOUR ONE)				
7	Communal Property	0.41(ZERO POINT				
	Associations	FOUR ONE)				
8	Institutional	1.64(ONE POINT SIX				
		FOUR)				
9	National Monuments	1.64(ONE POINT SIX				
		FOUR)				
10	Municipal	1.64(ONE POINT SIX				
		FOUR)				
11	Public Benefit	0.41(ZERO POINT				
	Organizations	FOUR ONE)				

12	Public Service	0.41(ZERO POINT	
	Infrastructure	FOUR ONE)	
13	Special Purpose	1.64(ONE POINT SIX	
		FOUR)	
14	State owned	2.42 (TWO POINT	
		TWO FOUR)	
15	Place of Worship	1.64(ONE POINT SIX	
		FOUR)	
16	Properties leased by	1.64(ONE POINT SIX	
	the Municipality	FOUR)	

The following rates rebates shall be granted on the assessed rates

UMVOTI MUNICIPALITY: RATES RELIEF FOR THE FINANCIAL YEAR 2017/2018						
Category of Property	Category of Owner	Impermissible in terms of S17 of the MPRA	Rebate	Reduction in value before rating	Exemption from Rates	Phasing In Discount of rates in terms of section 21
Residential		R15,000 reduction before rating		R60,000		
Sectional Title Residential		R15,000 reduction before rating		R60,000		
Agricultural and small holdings			20%			
Institutional					100%	100% discount of the assessed rates
National Monuments					100%	
Municipal					100%	
Public Benefit Organizations					100%	
Public Service		The first 30% of the value			100%	

Infrastructure			
Place of	100%		
Worship			
Owners of	100%		
Property			
registered as			
Indigents			
Owners of	60%		
property			
registered as			
Pensioners			
(R6000			
income limit,			
unlimited			
Market value)			

#### **TARRIFF OF CHARGES**

All Municipal Tariff of charges has been amended and will lie open for inspection at the office of the Municipal Manager, Budget and Treasury Office, Municipal Web Site and the Library together with the 2017/2018 Capital and Operating budget, during office hours 08:00 am to 16:30 from Monday to Friday.

Rates will be levied in 11 equal installments commencing with the August billing with the final installment being raised in June 2018.

All accounts are due and payable within 12 days from date of account and interest will be raised on all outstanding amounts at a rate of 1.5% per month. Disconnection will follow thereafter and the onus is upon the consumer to ensure that accounts are paid by due date as council does not accept any responsibility of warning notices not being delivered prior to disconnection.

Prepaid clients who goes into arrears with their rates and refuse accounts will be blocked from purchasing any prepaid electricity until their accounts are fully settled.

The English text is considered the correct publication in the event of any errors or omissions.

Mr M F Maphanga Acting Municipal Manager

Notice 4134

3–10

Printed by and obtainable from the Government Printer, Bosman Street, Private Bag X85, Pretoria, 0001. Contact Centre Tel: 012-748 6200. eMail: info.egazette@gpw.gov.za Publications: Tel: (012) 748 6053, 748 6061, 748 6065