

KwaZulu-Natal Province KwaZulu-Natal Provinsie

ISIFUNDAZWE SAKWAZULU-NATALI

Provincial Gazette • Provinsiale Koerant • Igazethi Yesifundazwe


(Registered at the post office as a newspaper) • (As 'n nuusblad by die poskantoor geregistreer) (Irejistiwee njengephephandaba eposihhovisi)

PIETERMARITZBURG

Vol. 11

5 OCTOBER 2017 5 OKTOBER 2017 5 KUMFUMFU 2017 No. 1884

PART1 OF 2



IMPORTANT NOTICE:

THE GOVERNMENT PRINTING WORKS WILL NOT BE HELD RESPONSIBLE FOR ANY ERRORS THAT MIGHT OCCUR DUE TO THE SUBMISSION OF INCOMPLETE / INCORRECT / ILLEGIBLE COPY.

NO FUTURE QUERIES WILL BE HANDLED IN CONNECTION WITH THE ABOVE.

CONTENTS

		Gazette	Page
		No.	No.
	GENERAL NOTICES • ALGEMENE KENNISGEWINGS		
39 39	KwaZulu-Natal Gaming and Betting Act, 2010 (Act No. 08 of 2010): Public hearings for application received for amendment of licence conditions: Sibaya Casino: Increase in the number of gaming positions	1884	11
39	KwaZulu-Natal Wet op Dobbel en Weddenskappe, 2010 (Wet No. 08 van 2010): Openbare hore vir aansoek ontvang vir wysiging van lisensievoorwaardes: Sibaya Casino: Verhoging in die aantal speelposisies	1884	11
	PROVINCIAL NOTICES • PROVINSIALE KENNISGEWINGS		
107 108	UGU District Municipality: Tariff of charges 2016/2017 with effect from 1 July 2016 (excluding vat) KwaZulu-Natal Land Administrationand Immovable Asset Management Act (2/2014): Remainder of Erf 250,	1884	13
	Pietermaritzburg	1884	25
50	Road Carrier Permits: KwaZulu-Natal	1884	26
51	Department of Economic Development Tourism and Environmental Affairs: Register of nominations to the Board of Trustees of the RBIDZ (Richards Bay Industrial Development Zone)	1884	195

No. 1884 3



LIST OF TARIFF RATES FOR PUBLICATION OF NOTICES COMMENCEMENT: 1 APRIL 2016

NATIONAL AND PROVINCIAL

Notice sizes for National, Provincial & Tender gazettes 1/4, 2/4, 3/4, 4/4 per page. Notices submitted will be charged at R1000 per full page, pro-rated based on the above categories.

Pricing for National, Provincial - Variable Priced Notices				
Notice Type Page Space New Price (R)				
Ordinary National, Provincial	1/4 - Quarter Page	250.00		
Ordinary National, Provincial	2/4 - Half Page	500.00		
Ordinary National, Provincial	3/4 - Three Quarter Page	750.00		
Ordinary National, Provincial	4/4 - Full Page	1000.00		

EXTRA-ORDINARY

All Extra-ordinary National and Provincial gazette notices are non-standard notices and attract a variable price based on the number of pages submitted.

The pricing structure for National and Provincial notices which are submitted as **Extra ordinary submissions** will be charged at **R3000** per page.

The **Government Printing Works** (**GPW**) has established rules for submitting notices in line with its electronic notice processing system, which requires the use of electronic *Adobe* Forms. Please ensure that you adhere to these guidelines when completing and submitting your notice submission.

CLOSING TIMES FOR ACCEPTANCE OF NOTICES

- 1. The *Government Gazette* and *Government Tender Bulletin* are weekly publications that are published on Fridays and the closing time for the acceptance of notices is strictly applied according to the scheduled time for each gazette.
- 2. Please refer to the Submission Notice Deadline schedule in the table below. This schedule is also published online on the Government Printing works website <u>www.gpwonline.co.za</u>

All re-submissions will be subject to the standard cut-off times. All notices received after the closing time will be rejected.

Government Gazette Type	Publication Frequency	Publication Date	Submission Deadline	Cancellations Deadline
National Gazette	Weekly	Friday	Friday 15h00 for next Friday	Tuesday, 15h00 - 3 days prior to publication
Regulation Gazette	Weekly	Friday	Friday 15h00, to be published the following Friday	Tuesday, 15h00 - 3 days prior to publication
Petrol Price Gazette	As required	First Wednesday of the month	One week before publication	3 days prior to publication
Road Carrier Permits	Weekly	Friday	Thursday 15h00, to be published the following Friday	3 days prior to publication
Unclaimed Monies (justice, labour or lawyers)	January / As required 2 per year	Any	15 January / As required	3 days prior to publication
Parliament (acts, white paper, green paper)	As required	Any		3 days prior to publication
Manuals	As required	Any	None	None
State of Budget (National Treasury)	Monthly	Any	7 days prior to publication	3 days prior to publication
Legal Gazettes A, B and C	Weekly	Friday	One week before publication	Tuesday, 15h00 - 3 days prior to publication
Tender Bulletin	Weekly	Friday	Friday 15h00 for next Friday	Tuesday, 15h00 - 3 days prior to publication
Gauteng	Weekly	Wednesday	Two weeks before publication	3 days after submission deadline
Eastern Cape	Weekly	Monday	One week before publication	3 days prior to publication
Northern Cape	Weekly	Monday	One week before publication	3 days prior to publication
North West	Weekly	Tuesday	One week before publication	3 days prior to publication
KwaZulu-Natal	Weekly	Thursday	One week before publication	3 days prior to publication
Limpopo	Weekly	Friday	One week before publication	3 days prior to publication
Mpumalanga	Weekly	Friday	One week before publication	3 days prior to publication
Gauteng Liquor License Gazette	Monthly	Wednesday before the First Friday of the month	Two weeks before publication	3 days after submission deadline
Northern Cape Liquor License Gazette	Monthly	First Friday of the month	Two weeks before publication	3 days after submission deadline
National Liquor License Gazette	Monthly	First Friday of the month	Two weeks before publication	3 days after submission deadline
Mpumalanga Liquor License Gazette	2 per month	Second & Fourth Friday	One week before	3 days prior to publication

EXTRAORDINARY GAZETTES

3. *Extraordinary Gazettes* can have only one publication date. If multiple publications of an *Extraordinary Gazette* are required, a separate Z95/Z95Prov *Adobe* Forms for each publication date must be submitted.

NOTICE SUBMISSION PROCESS

- 4. Download the latest *Adobe* form, for the relevant notice to be placed, from the **Government Printing Works** website <u>www.gpwonline.co.za</u>.
- 5. The *Adobe* form needs to be completed electronically using *Adobe Acrobat / Acrobat Reader*. Only electronically completed *Adobe* forms will be accepted. No printed, handwritten and/or scanned *Adobe* forms will be accepted.
- 6. The completed electronic *Adobe* form has to be submitted via email to <u>submit.egazette@gpw.gov.za</u>. The form needs to be submitted in its original electronic *Adobe* format to enable the system to extract the completed information from the form for placement in the publication.
- 7. Every notice submitted **must** be accompanied by an official **GPW** quotation. This must be obtained from the *eGazette* Contact Centre.
- 8. Each notice submission should be sent as a single email. The email **must** contain **all documentation relating to a particular notice submission**.
 - 8.1. Each of the following documents must be attached to the email as a separate attachment:
 - 8.1.1. An electronically completed Adobe form, specific to the type of notice that is to be placed.
 - 8.1.1.1. For National *Government Gazette* or *Provincial Gazette* notices, the notices must be accompanied by an electronic Z95 or Z95Prov *Adobe* form
 - 8.1.1.2. The notice content (body copy) **MUST** be a separate attachment.
 - 8.1.2. A copy of the official **Government Printing Works** quotation you received for your notice . (*Please see Quotation section below for further details*)
 - 8.1.3. A valid and legible Proof of Payment / Purchase Order: **Government Printing Works** account customer must include a copy of their Purchase Order. **Non-Government Printing Works** account customer needs to submit the proof of payment for the notice
 - 8.1.4. Where separate notice content is applicable (Z95, Z95 Prov and TForm 3, it should **also** be attached as a separate attachment. (*Please see the Copy Section below, for the specifications*).
 - 8.1.5. Any additional notice information if applicable.
- 9. The electronic *Adobe* form will be taken as the primary source for the notice information to be published. Instructions that are on the email body or covering letter that contradicts the notice form content will not be considered. The information submitted on the electronic *Adobe* form will be published as-is.
- 10. To avoid duplicated publication of the same notice and double billing, Please submit your notice ONLY ONCE.
- 11. Notices brought to **GPW** by "walk-in" customers on electronic media can only be submitted in *Adobe* electronic form format. All "walk-in" customers with notices that are not on electronic *Adobe* forms will be routed to the Contact Centre where they will be assisted to complete the forms in the required format.
- 12. Should a customer submit a bulk submission of hard copy notices delivered by a messenger on behalf of any organisation e.g. newspaper publisher, the messenger will be referred back to the sender as the submission does not adhere to the submission rules.

QUOTATIONS

- 13. Quotations are valid until the next tariff change.
 - 13.1. Take note: GPW's annual tariff increase takes place on 1 April therefore any quotations issued, accepted and submitted for publication up to 31 March will keep the old tariff. For notices to be published from 1 April, a quotation must be obtained from GPW with the new tariffs. Where a tariff increase is implemented during the year, GPW endeavours to provide customers with 30 days' notice of such changes.
- 14. Each quotation has a unique number.
- 15. Form Content notices must be emailed to the eGazette Contact Centre for a quotation.
 - 15.1. The *Adobe* form supplied is uploaded by the Contact Centre Agent and the system automatically calculates the cost of your notice based on the layout/format of the content supplied.
 - 15.2. It is critical that these *Adobe* Forms are completed correctly and adhere to the guidelines as stipulated by **GPW**.

16. APPLICABLE ONLY TO GPW ACCOUNT HOLDERS:

- 16.1. GPW Account Customers must provide a valid GPW account number to obtain a quotation.
- 16.2. Accounts for **GPW** account customers **must** be active with sufficient credit to transact with **GPW** to submit notices.
 - 16.2.1. If you are unsure about or need to resolve the status of your account, please contact the GPW Finance Department prior to submitting your notices. (If the account status is not resolved prior to submission of your notice, the notice will be failed during the process).

17. APPLICABLE ONLY TO CASH CUSTOMERS:

- 17.1. Cash customers doing **bulk payments** must use a **single email address** in order to use the **same proof of payment** for submitting multiple notices.
- 18. The responsibility lies with you, the customer, to ensure that the payment made for your notice(s) to be published is sufficient to cover the cost of the notice(s).
- 19. Each quotation will be associated with one proof of payment / purchase order / cash receipt.
 - 19.1. This means that the quotation number can only be used once to make a payment.

COPY (SEPARATE NOTICE CONTENT DOCUMENT)

- 20. Where the copy is part of a separate attachment document for Z95, Z95Prov and TForm03
 - 20.1. Copy of notices must be supplied in a separate document and may not constitute part of any covering letter, purchase order, proof of payment or other attached documents.

The content document should contain only one notice. (You may include the different translations of the same notice in the same document).

20.2. The notice should be set on an A4 page, with margins and fonts set as follows:

Page size = A4 Portrait with page margins: Top = 40mm, LH/RH = 16mm, Bottom = 40mm; Use font size: Arial or Helvetica 10pt with 11pt line spacing;

Page size = A4 Landscape with page margins: Top = 16mm, LH/RH = 40mm, Bottom = 16mm; Use font size: Arial or Helvetica 10pt with 11pt line spacing;

CANCELLATIONS

- 21. Cancellation of notice submissions are accepted by GPW according to the deadlines stated in the table above in point 2. Non-compliance to these deadlines will result in your request being failed. Please pay special attention to the different deadlines for each gazette. Please note that any notices cancelled after the cancellation deadline will be published and charged at full cost.
- 22. Requests for cancellation must be sent by the original sender of the notice and must accompanied by the relevant notice reference number (N-) in the email body.

AMENDMENTS TO NOTICES

23. With effect from 01 October 2015, **GPW** will not longer accept amendments to notices. The cancellation process will need to be followed according to the deadline and a new notice submitted thereafter for the next available publication date.

REJECTIONS

- 24. All notices not meeting the submission rules will be rejected to the customer to be corrected and resubmitted. Assistance will be available through the Contact Centre should help be required when completing the forms. (012-748 6200 or email info.egazette@gpw.gov.za). Reasons for rejections include the following:
 - 24.1. Incorrectly completed forms and notices submitted in the wrong format, will be rejected.
 - 24.2. Any notice submissions not on the correct Adobe electronic form, will be rejected.
 - 24.3. Any notice submissions not accompanied by the proof of payment / purchase order will be rejected and the notice will not be processed.
 - 24.4. Any submissions or re-submissions that miss the submission cut-off times will be rejected to the customer. The Notice needs to be re-submitted with a new publication date.

APPROVAL OF NOTICES

- 25. Any notices other than legal notices are subject to the approval of the Government Printer, who may refuse acceptance or further publication of any notice.
- 26. No amendments will be accepted in respect to separate notice content that was sent with a Z95 or Z95Prov notice submissions. The copy of notice in layout format (previously known as proof-out) is only provided where requested, for Advertiser to see the notice in final Gazette layout. Should they find that the information submitted was incorrect, they should request for a notice cancellation and resubmit the corrected notice, subject to standard submission deadlines. The cancellation is also subject to the stages in the publishing process, i.e. If cancellation is received when production (printing process) has commenced, then the notice cannot be cancelled.

GOVERNMENT PRINTER INDEMNIFIED AGAINST LIABILITY

- 27. The Government Printer will assume no liability in respect of-
 - 27.1. any delay in the publication of a notice or publication of such notice on any date other than that stipulated by the advertiser;
 - 27.2. erroneous classification of a notice, or the placement of such notice in any section or under any heading other than the section or heading stipulated by the advertiser;
 - 27.3. any editing, revision, omission, typographical errors or errors resulting from faint or indistinct copy.

LIABILITY OF ADVERTISER

28. Advertisers will be held liable for any compensation and costs arising from any action which may be instituted against the Government Printer in consequence of the publication of any notice.

CUSTOMER INQUIRIES

Many of our customers request immediate feedback/confirmation of notice placement in the gazette from our Contact Centre once they have submitted their notice – While **GPW** deems it one of their highest priorities and responsibilities to provide customers with this requested feedback and the best service at all times, we are only able to do so once we have started processing your notice submission.

GPW has a 2-working day turnaround time for processing notices received according to the business rules and deadline submissions.

Please keep this in mind when making inquiries about your notice submission at the Contact Centre.

- 29. Requests for information, quotations and inquiries must be sent to the Contact Centre ONLY.
- 30. Requests for Quotations (RFQs) should be received by the Contact Centre at least **2 working days** before the submission deadline for that specific publication.

PAYMENT OF COST

- 31. The Request for Quotation for placement of the notice should be sent to the Gazette Contact Centre as indicated above, prior to submission of notice for advertising.
- 32. Payment should then be made, or Purchase Order prepared based on the received quotation, prior to the submission of the notice for advertising as these documents i.e. proof of payment or Purchase order will be required as part of the notice submission, as indicated earlier.
- 33. Every proof of payment must have a valid **GPW** quotation number as a reference on the proof of payment document.
- 34. Where there is any doubt about the cost of publication of a notice, and in the case of copy, an enquiry, accompanied by the relevant copy, should be addressed to the Gazette Contact Centre, **Government Printing Works**, Private Bag X85, Pretoria, 0001 email: <u>info.egazette@gpw.gov.za</u> before publication.
- 35. Overpayment resulting from miscalculation on the part of the advertiser of the cost of publication of a notice will not be refunded, unless the advertiser furnishes adequate reasons why such miscalculation occurred. In the event of underpayments, the difference will be recovered from the advertiser, and future notice(s) will not be published until such time as the full cost of such publication has been duly paid in cash or electronic funds transfer into the **Government Printing Works** banking account.
- 36. In the event of a notice being cancelled, a refund will be made only if no cost regarding the placing of the notice has been incurred by the **Government Printing Works**.
- 37. The **Government Printing Works** reserves the right to levy an additional charge in cases where notices, the cost of which has been calculated in accordance with the List of Fixed Tariff Rates, are subsequently found to be excessively lengthy or to contain overmuch or complicated tabulation.

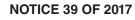
PROOF OF PUBLICATION

- 38. Copies of any of the *Government Gazette* or *Provincial Gazette* can be downloaded from the **Government Printing Works** website <u>www.gpwonline.co.za</u> free of charge, should a proof of publication be required.
- 39. Printed copies may be ordered from the Publications department at the ruling price. The **Government Printing Works** will assume no liability for any failure to post or for any delay in despatching of such *Government Gazette*(s).

GOVERNMENT PRINTING WORKS CONTACT INFORMATION

Physical Address:	Postal Address:	GPW Banking Details:
Government Printing Works	Private Bag X85	Bank: ABSA Bosman Street
149 Bosman Street	Pretoria	Account No.: 405 7114 016
Pretoria	0001	Branch Code: 632-005
For Gazette and Notice submiss	ions: Gazette Submissions:	E-mail: submit.egazette@gpw.gov.za
For queries and quotations, con	tact: Gazette Contact Centre:	E-mail: info.egazette@gpw.gov.za
		Tel: 012-748 6200
Contact person for subscribers:	Mrs M. Toka:	E-mail: subscriptions@gpw.gov.za
		Tel: 012-748-6066 / 6060 / 6058
		Fax: 012-323-9574

GENERAL NOTICES • ALGEMENE KENNISGEWINGS





PUBLIC HEARINGS FOR APPLICATION RECEIVED FOR AMENDMENT OF LICENCE CONDITIONS- SIBAYA CASINO: INCREASE IN THE NUMBER OF GAMING POSITIONS

In terms of section 37 read with Regulation 21 of the KwaZulu-Natal Gaming and Betting Act, 2010 (Act No. 08 of 2010), notice is hereby given of an application for Amendment of Licence Conditions to increase the number of Gaming Positions for Sibaya Casino that public hearing will be held on Monday: 30 October 2017 at The Protea Hotel Edward, 149 O.R. Tambo (Marine) Parade, Durban, at 10:00.

DESCRIPTION	CURENT ALLOCATION	PROPOSED ALLOCATION
Gaming Machines	1200	1400
Gaming Tables	49	61

KENNISGEWING 39 VAN 2017



OPENBARE HOORE VIR AANSOEK ONTVANG VIR WYSIGING VAN LISENSIE VOORWAARDES- SIBAYA CASINO: VERHOGING IN DIE AANTAL SPEELPOSITIES

Ingevolge artikel 37 gelees met Regulasie 21 van die KwaZulu-Natal Wet op Dobbel en Weddenskappe, 2010 (Wet No. 08 van 2010), hiermee word kennis gegee van 'n aansoek om wysiging van lisensievoorwaardes om die aantal speelposisies vir Sibaya Casino te verhoog. 'n Openbare verhoor sal gehou word op Dinsdag: 30 Oktober 2017, by die **Protea Hotel Edward, 149 OR Tambo (Marine) Parade, Durban, om 10:00.**

BESKRYWING	LOPENDE TOEKENNING	VOORGESTELDE TOEKENNING
Dobbel Masjiene	1200	1400
Dobbel Tafels	49	61



ISAZISO NGOKULALELWA KWESICELO ESAMUKELIWE SOKUSHINTSHA IMIBANDELA YELAYISENSI YOKUGEMBULA- SIBAYA CASINO

Ngokwezinhlinzeko zesigaba 37 kanye nokomthethonqubo 21 wezokuGembula nokuBheja waKwaZulu-Natali, (uMthetho No. 08 ka 2010), ngalokhu lapha kunikezelwa isaziso sokuthi inkundla yomphakathi yezicelo ezilandelayo izobanjwa ngo **Msombuluko** zingu –**30 kuMfumfu kophezulu u 2017, eProtea Hotel, Edward, 149 O.R. Tambo (Marine) Parade, eThekwini, ngo 10:00.**

INCAZELO	UKWABIWA KWAMANJE	UKWABIWA NGOKWESICELO
Imishini Yokugembula	1200	200
Amatafula okugembula	49	61

PROVINCIAL NOTICES • PROVINSIALE KENNISGEWINGS

PROVINCIAL NOTICE 107 OF 2017

UGU DISTRICT MUNICIPALITY

TARIFF OF CHARGES 2016/2017 WITH EFFECT FROM 1 JULY 2016 (EXCLUDING VAT)

1. COUNCIL'S CHARGES FOR WATER SUPPLIED TO CONSUMERS

- (a) All consumers with a private water connection will be liable for the payment of a basic cost irrespective if water is supplied or not. The basic cost shall be calculated by multiplying the quota of a consumer by the amount of the basic cost.
- (b) Charges for water supplied shall be calculated by multiplying the consumption of the consumer by the applicable tariff code, by category of consumer.
- (c) The following tariff and basic costs will be implemented on all accounts submitted on or after 1 July 2016 based on the quota as allocated to the meter.

CONSUMPTION CHARGE

1. Properties zoned as Special and General Residential -Category A AND E

	2016/2-17	2015/2016	
0 to 6 KI	Free	Free	
Consumption within allocated quota	11.52	10.90	5.70%
Consumption exceeding allocated quota	20.65	19.54	5.70%

2. <u>Multi unit residential - Estates AND OTHER bulk users</u> Total Monthly Quota as per Service Level Agreement- Category B

	2016/2017	2015/2016	
For water consumption	8.12	7.68	5.70%
For water drawn in excess of quota	20.65	19.54	5.70%

3. Commercial, Industrial or other- Category C

For water consumption up to quota	11.47	10.85	5.70%
For water drawn in excess of quota	22.94	21.70	5.70%

4. Special Category - Category D

Basic to be determined as per Service Level Agreement Water Consumption determined as per Service Level Agreement

BASIC CHARGE

Category A to D

(d) A monthly basic charge per kilolitre quota (or part thereof) per day which cost shall be paid at Council's option by the consumer and/or legal owner of the property serviced by the meter – R 146.55 (R 138.65 (2015/2016)
 Consumers residing in areas currently categorised as rural areas by the municipality will receive a 75% rebate on the basic charge.

Category E

(e) A monthly basic charge per kilolitre quota of 0.71 kilolitres per day, which cost shall be paid at Council's option by the consumers residing in areas currently categorised as sub-economic by the municipality-R104.05 (2015/2016: R98.44)

(f) Water and Sanitation Basic Charges- other

Category	Adjusted billing to		
Schools	One Basic per meter + Charge per Kilolitre		
Religious institutions & non profit organisations	One Basic per meter + Charge per Kilolitre		
Industrial	Calculated Quota		
Category E	Sub-economic		
Category F	Indigent		

2. COUNCIL'S CHARGE FOR A NEW WATER AND SANITATION CONNECTION

2.1 WATER

SIZE	2017/2016	2016/2015	% Increase
15 mm [Other]	2,814.26	2,662.50	5.70%
20 mm	5,097.86	4,822.95	5.70%
25 mm	6,611.15	6,254.64	5.70%
40 mm	10,340.80	9,783.16	5.70%
SIZE		Deposit Required	
50mm	Cost plus 10%	12000.00	
75mm	Cost plus 10%	13000.00	
100mm	Cost plus 10%	14000.00	
50mm combination	Cost plus 10%	16000.00	

2.2 SANITATION

SIZE	2016/2017	2015/2016	% Increase
110mm standard connection, 6m from the boundary of the property to be connected	1,793.71	1,696.98	5.70%
160mm Standard connection 6m from the boundary of the property to be connected	2,307.23	2,182.81	5.70%
SIZE	2016/2017	2015/2016	
110mm under gravel, situated more than 6m from boundary of the property to be connected	Cost plus 10%	Cost plus 10%	
160mm under gravel, situated more than 6m from boundary of the property to be connected	Cost plus 10%	Cost plus 10%	
110mm under tarmac road, situated more than 6m from boundary of the property to be connected	Cost plus 10%	Cost plus 10%	
160mm under tarmac road, situated more than 6m from boundary of the property to be connected	Cost plus 10%	Cost plus 10%	

3. COUNCIL'S CHARGES FOR MISCELLANEOUS SERVICES

	SERVICE	2016/2017	2015/2016	% INCREASE
1.	Testing water meters 15 mm and 20 mm	1,156.81	1,094.43	5.70%
2.	Reconnection/Requested Disconnection of supply	244.14	247.14	5.70%
3.	Reconnection of supply outside working hours	1,064.77	1,007.35	5.70%
4.	Restriction (Credit control)	250.08	236.59	5.70%
5.	Disconnection (Credit control)	583.52	552.05	5.70%
6.	Special meter readings	833.58	788.63	5.70%
7.	Inspection of leaks in terms of Section 23(c)	1,112.67	1,052.67	5.70%
8.	Any other service			5.70%
9.	For water drawn from an unmetered point of supply per hour or part thereof	850.27	804.42	5.70%
10.	For water drawn from a hydrant standpipe	11.47/kl	10.85/kl	5.70%
11.	Availability charge per fire hydrant standpipe	87.86 per month per fire hydrant	83.12 per month per fire hydrant	5.70%

12.	Water supplied by tanker less/equal to 6kl	1,202.44	1,137.60	5.70%
13.	Plan approval fee	264.54	250.28	5.70%
14.	Inspection Fee per visit	538.39	509.36	5.70%
				5.70%
15.	Clearance Certificates	278.05	263.06	5.70%
16.	Drainage Certificate Fee	218.63	206.84	5.70%
17.	Application in terms of New Planning Act	2,719.16	2,572.53	5.70%
18.	Town Planning Applications	264.54	250.28	5.70%
19.	Miscellaneous charges	Cost + 10%	Cost + 10%	5.70%
20.	Administration fee/ Town Planning related matters	214.16	202.61	5.70%
21.	Administration fee/ Town Planning related matters	538.39	509.36	5.70%

4. WATER AVAILABILITY CHARGE for the year 2016/2017 raised in terms of Section 10G(7) of the Local Government Transitional Act, and the regulations framed in terms of Section 47 of the Ordinance 27/63, the Council levy a uniform WATER RATE as set out hereunder, on all land subject to such rate, within local authority areas and townships within the defined areas of the former Lower South Coast and Umzinto Regional Water Services Corporations, for the financial year ending 30 June 2017:

A UNIFORM CHARGE OF R1,758.67 (2015/2016: R1,663.83) PER YEAR PER RATED LOT IRRESPECTIVE OF AREA

The final date for payment of such charge shall be **<u>30 NOVEMBER 2016</u>**.

5. COUNCIL'S CHARGES FOR SANITATION SERVICES

		2016/2017	2015/2016	% INCREASE (DECREASE)
5.1	Waterborne Sanitation (All Areas) Residential			
	Basic Charge (per unit / per property) Charge per kilolitre (water consumption)	269.16 3.57	269.16 3.38	0.00% 5.70%
	Conservancy with a Main line facility to Pay 2 x basic fee	538.30	538.30	0.00%
	Industrial/ Commercial			
	Basic Charge (per quota) Charge per kilolitre	269.16 3.57	269.16 3.38	0.00% 5.70%
	For any sewage effluent delivered to the sewerage works for processing, per kilolitre or part thereof	26.79	25.35	5.70%
5.3	Conservancy Tank Clearances (All Ugu) Residential			
	Basic Charge (per unit/ per property) Charge per kilolitre(water consumption)	269.16 3.57	269.16 3.38	0.00% 5.70%
	SINGLE RESIDENTIAL UNITS FIRST LOAD 100% OF APPROVED TARIFF -	372.42	352.33	5.70%
	SECOND LOAD 70% OF APPROVED			

		2016/2017	2015/2016	% INCREASE (DECREASE)
	TARIFF-	260.69	246.63	5.70%
	THIRD LOAD AND MORE 50% OF APPROVED	186.21	176.17	5.70%
	ON CONDITION THAT THERE IS A SPLIT OF GREY AND BLACK WATER As approved by a municipal inspector	8		
	Industrial/Commercial Basic Charge(per quota) Charge per kilolitre Conservancy tank customers will receive one load per month included in the basic charge tariff	269.16 3.57	269.16 3.38	0.00% 5.70%
5.4	Adhoc Vacuum tanker services (All Ugu) For each draw requested	508.21	480.80	5.70%
5.5	 Removal of conservancy tank effluent: - For the removal of conservancy effluent per load or part thereof after normal office hours (Monday to Friday). An applicant for the supply of a conservancy service shall pay a deposit equivalent to the rand value of the number of estimated additional monthly draws 	2,107.15	1,993.52	5.70%
5.6	anticipated. 1) Conservancy tank additional draws are performed on a cash basis, unless there is a consumer account	510,60	483,07	5.70%
	reflecting an appropriate deposit. 2) Conservancy tank draws shall be performed within 48 hours of request and/or confirmation of receipt of monies.	357,42	338,15	5.70%
	 3) It is the responsibility of the person requesting a draw to get a reference number for follow-up queries. 	255,31	241,54	5.70%
5.7	Septic Tank Charge: - Umdoni Municipality - Per Draw Provided:	1,339.36	1,267.14	5.70%
	 i) The septic tank must be located and exposed by the owner. ii) The effluent in the septic tank must be liquefied by the owner. iii) The septic tank must be accessible for removal. This service is performed on a cash basis only. 			
5.8	Leachate Removal Charge: - Umdoni Municipality - Per Draw	240.43	227.46	5.70%

2016/2017	2015/2016	% INCREASE (DECREASE)

6. Tariff of charges for GIS Copies of Maps - all prices excl vat

Size	Colour Copy		Black and White Copy		Standard photo Copy		% Increase / (Decrease)
	2016 / 2017	2015 / 2016	2016 / 2017	2015 / 2016	2016 / 2017	2015 / 2016	
AO	273.19	258.46	136.59	129.22		-	5.70%
A1	204.89	193.84	102.44	96.92		-	5.70%
A2	136.59	129.22	68.29	64.61		-	5.70%
A3	81.18	76.80	40.97	38.76	6.82	6.45	5.70%
A4	68.29	64.61	34.14	32.30	2.73	2.58	5.70%
Electronic Soft copy on CD	68.29	64.61				-	5.70%
Images (per MB)	55.76	52.75	34.14	32.30			5.70%

7.1 CAPITAL CONTRIBUTIONS FOR 2016/2017

Capital contribution shall be based on the actual demand and actual current cost that each development requires as calculated by a registered Civil Engineer and agreed to by Ugu Water Services Authority. The design shall be in terms of the Guidelines for Engineering Services and the National Building Regulations (SANS 0400). Failing to submit an Engineers report the following will apply:

COST PER QUOTA

SANITATION

OUTFALL SEWER/PUMPING MAIN	R 7 884.00
WASTE WATER TREATMENT WORKS	R 7 489.80
TOTAL	R 15 373.80
ONE QUOTA = 1000 LITERS	
WATER	COST PER QUOTA
NETWORK	
DAM	R 2 299.50
SUPPLY PIPELINE	R 2 089.26
PUMPSATION	R 2 969.64
RESERVOIR	R 2 233.80
WATER PURIFICATION WORKS	R 2 759.40
TOTAL	R 12 351.60
ONE QUOTA = 1000 LITERS	

CONTRIBUTIONS

		SANITATION
	WATER QUOTA	QUOTA
RESIDENTIAL 1		
SUB ECONOMIC (250 TO 400)	0.25	0.20
LOW (401 TO 700M ²)	0.60	0.50
MIDDLE (701 TO 900 M ²)	0.80	0.65
HIGH (901 TO 2000)	1.00	1.00
GRANNY FLAT	0.50	0.40
RESIDENTIAL 2 AND 3		
LOW (30 TO 60 M ²)	0.60	0.50
MIDDLE (61 TO 200 M ²)	0.80	0.65
HIGH (201 TO 500)	1.00	1.00
RESIDENTIAL 4 (HIGH RISE)	1.00	1.00
LOW (30 TO 50 M ²)	0.45	0.40
MIDDLE(51 TO 80 M ²)	0.60	0.50
HIGH (81 TO 200 M ²)	0.75	0.70
OFFICE /100M ²	0.40	0.40
SHOPS/100M ²	0.40	0.40
	WATER QUOTA	SANITATION QUOTA
CLINIC/BED	0.25	0.25
RETIREMENT VILLAGE/PERSON		
FRAIL CARE/PERSON	0.25	0.25
BEDSITTER/PERSON	0.25	0.25
UNITS/UNIT	0.50	0.50
HOSTELS/PUPIL	0.15	0.15
CRECHE/PUPIL	0.02	0.02
SCHOOLS/PUPIL	0.02	0.02
HOSPITAL/BED	0.25	0.25
RESTAURANT/SEAT	0.09	0.09
WAREHOUSE/ VEHICLE SHOWROOM(EXCL. OFFICE) /100 M ²	0.20	0.20
INDUSTRIAL(EXCL.OFFICE) /100M ²	0.40	0.40
CARAVAN PARK/SITE	0.60	0.5
CONFERENCE CENTRE/HALL / PER SEAT	0.09	0.09
GOLF ESTATE /HECTARE	5.00	0.00
SERVICE STATION/WORKSHOP/100M ²	0.40	0.40

B&B AND GUESTHOUSE/LODGE/ROOM	0.60	0.50
HOTEL/ROOM	0.60	0.60
CHURCH/RELIGIOUS INSTITUTIONS	1.00	1.00
HALLS AND CLUB HOUSES	1.00	1.00
CAR WASH	7.68	7.68

QUOTA		
	WATER QUOTA	SANITATION QUOTA
RESIDENTIAL 1		
SUB ECONOMIC (250 TO 400)	0.20	0.20
LOW (401 TO 700M ²)	0.5	0.40
MIDDLE (701 TO 900 M ²)	0.7	0.6
HIGH (901 TO 2000)	1.0	1.0
GRANNY FLAT	0.5	0.4
RESIDENTIAL 2 AND 3		
LOW (30 TO 60 M ²)	0.6	0.50
MIDDLE (61 TO 200 M ²)	0.8	0.6
HIGH (201 TO 500)	1.00	1.00
RESIDENTIAL 4 (HIGH RISE)		
LOW (30 TO 50 M ²)	0.4	0.40
MIDDLE(51 TO 80 M ²)	0.6	0.50
HIGH (81 TO 200 M ²)	0.80	0.70
OFFICE / 100M ²	0.4	0.40
SHOPS/100M ²	0.4	0.40
		SANITATION QUOTA
CLINIC/BED	0.2	0.2
RETIREMENT VILLAGE/PERSON		
FRAIL CARE/PERSON	0.2	0.2
BEDSITTER/PERSON	0.2	0.2
UNITS/UNIT	0.5	0.50
HOSTELS/PUPIL	0.16	0.15
CRECHE/PUPIL	0.02	0.02
SCHOOLS/PUPIL	0.02	0.02
HOSPITAL/BED	0.2	0.2
RESTAURANT/SEAT WAREHOUSE(EXCL. OFFICE)	0.10	0.09
/100 M ² INDUSTRIAL(EXCL.OFFICE)	0.3	0.10
/100M ²	0.4	0.20
	0.4	0.4
CONFERENCE CENTRE/SEAT	0.10	0.09

GOLF ESTATE /HECTARE	5.35	0.00
SERVICE STATION/WORKSHOP/100M ²	0.2	0.2
B&B AND GUESTHOUSE/LODGE/ROOM	0.5	0.4
HOTEL/ROOM	0.5	0.4
CHURCH/RELIGIOUS INSTITUTIONS	1.0	1.00
HALLS AND CLUB HOUSES	1.0	1.00

7.2 QUOTA

Quota can be bought at the rate (tariff) applicable when the development was constructed.

7.3 NUMBER OF BASIC CHARGES

Number of Basic charges shall be based on the actual number of units for each property. The number of basic charges shall be calculated as per the Guidelines for Engineering Services and based on the number of units, unit size and consumption per unit.

8. INDUSTRIAL EFFLUENT CHARGES

The charges payable by the owner or occupier, as the case may be, of the manufacturing premises for the use of the Council's sewers in respect of the discharge and conveyance therein of trade effluent from the manufacturing premises, including the use of the Council's sewage purification works for purification of the trade effluent, shall be determined in accordance with the provisions of this by-law. Accounts will be rendered as soon as possible after each period of six months ending on 31st December, or 30th June of each year and shall apply to such periods. Where during any such six monthly period there has been a change of ownership or occupancy necessitating an apportionment of the amount due to the Council, the Council will apportion the amount between the parties concerned in a manner proportionate to the quantity of trade effluent discharged during the relevant respective periods of ownership or occupancy. Nothing herein shall be construed as preventing the Council from submitting accounts on a monthly basis should such practice be considered more expedient by the Council.

The General Manager: Water Services may base the trade effluent charge as described in paragraph (p) section (a), on the highest COD of one, or more samples collected from the trade effluent sampling point.

The charge to be levied by the General Manager: Water Services in respect to trade effluent discharged into its sewers from manufacturing premises shall be assessed in accordance with the following formula: -

 $R = A + ((COD/1000) \times B)$

WHERE

- R is the rate in cents per kilolitre due to the Council.
- A is the basic carriage tariff expressed in cents per kilolitre, determined annually in advance by the Council. The value of A is R 5.65 (5.70%)
- B is the basic treatment tariff expressed in cents per kilogram of COD, determined annually in advance by the Council. The value of B is R0.53 (5.70%)
- COD is the chemical oxygen demand value expressed in milligram of COD per litre of effluent recorded in snap samples of effluent collected as and when deemed fit by the General Manager: Water Services.

The charges payable by the owner or occupier will also include any other charges as may be applicable.

- A copy of the methods of chemical analysis and testing procedures used to determine the COD for the purpose of calculating the charge equation described above shall be kept available by the General Manager: Water Services for inspection by the owner or occupier of any premises concerned. The method of chemical analysis will in all respects follow the STANDARD METHODS FOR WATER ANALYSES published by the SOUTH AFRICAN BUREAU OF STANDARDS being SABS METHOD 1048 CHEMICAL OXYGEN DEMAND OF WATER.
- In the absence of any direct measurement, the quality of trade effluent discharged into the Council's sewers from any particular manufacturing premises during any period shall be estimated and determined by the General Manager: Water Services by reference to the quantity of water consumed on such premises during such period. The quantity of water consumed on such premises shall be determined by reference to the Council's water meters in the case of water obtained from the Council and by meter or by calculation in the case of water obtained from any other source, including water emerging from material processed on the premises. In determining the quantity of trade effluent so discharged, due allowance shall be made for the quality of water which it is estimated is used for domestic purposes including gardening on such premises or any other purpose not resulting in the discharge of trade effluent and for water lost be reaction or evaporation during any processes on the manufacturing premises and, generally, the District Municipality shall take into consideration such matters as will enable it to estimate for the purpose of the by-laws the quantity of trade effluent discharged as aforesaid during any given period.

Industries linked to water borne sewer will be liable for the sanitation basic fee and charges per kilolitre as per charges set, over and above the industrial effluent charge, based on the calculated quota.

Description	2016/2017	2015/2016
		R
The charges for any sewage delivered for disposal to any		
Council facilities shall be assessed by an authorised		
officer in accordance with the prescribed tariff of charges:		
(a) Disposal of trade effluent from within the Council's		
area of jurisdiction delivered by private road tanker to		
Council facilities		
Per tanker load	R588.79	R557.04
(b) Disposal of trade effluent from without the Council's		
area of jurisdiction delivered by private road tanker to		
Council facilities		
Per tanker load		
	R1,056.36	R999.40
(c) Disposal of domestic effluent from within or without the		
Council's area of jurisdiction to Council facilities		
delivered by private road tanker per kilolitre,		
measured as the nominal carrying capacity, of the tanker	R176.06	R166.57
(ii) delivered by private road haulage in drums per		
drum of capacity not exceeding 150 litres	R35.21	R33.31

9. ACCEPTANCE OF SEWAGE DELIVERED BY ROAD HAULAGE

10. TARIFFS FOR INSTALLATION OF BASE TELECOMMUNICATION STATIONS

The MONTHLY tariffs for the new installation and the renewal of existing leases of base telecommunication stations on municipal property shall be as per the below mentioned tariff of charges:

- R5, 644.23 (R5,339.86)on property with an existing structure. *Tower erected on Municipal land (a Greenfield site)*

- R2, 822.11 (R2,669.92) for Co-Locators (Sub-leases) Billed to the main lessee, applicable to new leases signed or renewed after 1 July 2012

-R1, 128.85 (R1,067.97) for antennae's with no base stations Dependent on technical criteria, frequency emissions and site size being no greater than 5m2

It should be noted that for a single installation, a lease agreement will be entered into with one service provider. In the event of co-use of telecommunications masts by cellular network providers, the primary service provider with whom the municipality entered into lease agreement will be responsible for the account.

11. OFFENCES AND PENALTIES

Any offences and/or penalties raised by the municipality shall be affected as per Part 7 (General Provisions), clause 34, of the Gazetted Water Services Bylaws, as adopted in terms of Section 21 of the Water Services Act, Act No. 108 of 1997.

12. SPORTFIELDS AND MULTI - COURTS TARIFFS 2016/2017

The municipal has leased out the Ugu Sports and Leisure Centre to Cyassound Holdings for a period of 5 years ending 28 February 2020. The tariffs for the use of the facility will be determined by the lessor until the expiry of the lease contract.

13. PROMOTION OF ACCESS TO INFORMATION ACT (PAIA) SCHEDULE OF FEES

(Act No. 2 of 2000)[Regulation 6]

A request for access to a record, as contemplated in Section 18(1) of the Act, must be made in the form of Form A – PAIA REQUEST FOR ACCESS TO RECORD.

1. FEE STRUCTURE

Fees chargeable for the records of Ugu District Municipality;

Α.	REPRODUCTION FEES	
1.	For every photocopy of an A4 Size page or part thereof	R0.82
2.	For every printed copy of an A4 size page or part thereof held on a computer in electronic or machine readable form	R 0.58
3.	For a copy in a computer readable form on;	
3.1	Compact Disc (CD)	R54.14
3.2	Digital Video Disk (DVD)	R54.14
4.		
4.1	For transcription of visual images for an A4 size	R29.78
	page or part thereof	R85.70
4.2	For a copy of visual images	

		· · · · · · · · · · · · · · · · · · ·
5.		
5.1	For a transcription of an audio record, for an A4	R17.13
	size page or part thereof	R23.01
5.2	For a copy of an audio record	
6.	The request fee payable by every requested,	R47.35
	other than a personal requestor referred to in	
	section 22(1) of the Act	
В.	ACCESS FEES	
	Access fees payable by a requester referred to in	
	section 22(7) of the Act, unless exempted under	
	section 22(8) of the Act	
1.	For every photocopy of an A4 Size page or part	R0.82
	thereof	
2.	For every printed copy of an A4 size page or part	R0.58
	thereof held on a computer in electronic or	
	machine readable form	
3.	For a copy in a computer readable form on;	
3.1	Compact Disc (CD)	R54.14
3.2	Digital Video Disk (DVD)	R54.14
4.		
4.1	For transcription of visual images for an A4 size	R29.78
	page or part thereof	
4.2	For a copy of visual images	R81.19
5.		
5.1	For a transcription of an audio record, for an A4	R 16.24
	size page or part thereof	
5.2	For a copy of an audio record	R23.01
6.	To search for the record for disclosure, excluding	R20.29 per hour or part of
	the first hour, reasonably required time for such a	an hour
	search.	

COUNCIL'S TARIFF OF CHARGES FOR ATMOSPHERIC EMISSIONS LICENCE PROCESSING

- (a) All activities listed in terms of section 21 of the NEM-Air Quality Management Act (Act no. 39 of 2004) and Section 6 of Ugu District Municipality Air Quality Management by-law will be subject to the payment of an AEL processing fee.
- (b) The cost shall be calculated by using the AEL processing fee calculator which is prescribed by Ugu District Municipality with due consideration given to a myriad of factors.
- (c) The fee shall be implemented on all AEL applications submitted to the Air Quality Officer (AQO) for scrutiny and approval.

AEL FEE BANDS

APPLICATION BANDS BAND SIZ		SIZE	FEE SCHEDULE (R)/YEAR
Band 1	0	13	4,494.30
Band 2	14	21	11,235.75
Band 3	22	40	17,977.20
Band 4	41	60	24,718.65
Band 5	61	80	67 414.50
Band 6	81	100	89,886.00

PROVINCIAL NOTICE 108 OF 2017

KWAZULU-NATAL LAND ADMINISTRATION AND IMMOVABLE ASSET MANAGEMENT ACT, 2014 (ACT No. 2 OF 2014)

NOTICE IN TERMS OF SECTION 5(3) OF THE KWAZULU-NATAL LAND ADMINISTRATION AND IMMOVABLE ASSET MANAGEMENT ACT, 2014 (ACT NO. 2 OF 2014)

In terms of Section 5 of the KwaZulu-Natal Land Administration and Immovable Asset Management Act, 2014 (Act No. 2 of 2014), I Mr RR Pillay, Member of the Executive Council for Human Settlements and Public Works of the KwaZulu-Natal Provincial Government hereby give notice that I intend disposing the below mentioned property by way of donation to Msunduzi Municipality for public open space purposes:

- 1. Property description : Remainder of ERF 250 Pietermartzburg
- 2. Street Address : Corner of McCarthy Drive and Townbush Road
- 3. Extent : 4.3238 H
- 4. Title Deed : T1372/1902
- 5. Applicable rights over property : Wetland
- 6. Current Zoning : Conservation Area
- 7. Current usage : Conservation
- 8. Improvements : Vacant and unutilised land.

Written representations in regard to the proposed disposal of a right can be made, within thirty (30) days of the publication of this notice to the Head: Public Works (KwaZulu-Natal) at the address hereunder for my consideration

Contact details Head: Public Works (KwaZulu-Natal) Private Bag X9041 PIETERMARITZBURG 3200

Telephonic Enquiries: Professor Hlongwa Tel No.: (033) 355 5591 Fax No.: (033) 355 5655 -

		transport		GAZETTE
9		Department: Transport		LGKZNG23-2017-SEP
4		Province of KwaZulu-Natal		REGION: ALL
1)	Application	Number: APP0042138	2)	Gazette Number: LGKZNG23-2017-SEP
3)	Applicant: M ID NO. 60070 Association:		4)	Applicant Address: 10 IMFINGO GROVE KWAMASHU KWAZULU NATAL
				4360
5)		ence Holder: NOT APPLICABLE APPLICABLE	6)	Existing Licence Holder Address: NOT APPLICABLE
7)	Type of appl	ication: ADD AUTHORISATIONS/ROUTES	8)	Operating Licence Number: LGKZN1403000152
9)	Vehicle Type	e: MINIBUS	10)	1 X 15 (SEATED) + 0 (STANDING)
11)	Region: GRE	EATER NORTH		
12.1	CORNER RANK ON INNER CI PASSENG SAME RC 1.2 ALTEI BRIDGE (STREET I BHEJANE INTO UNG RIGHT IN TO NTUZ	BOULEVARD ROAD, INTO BOULEVARD RO I, ALONG NTUZUMA ACCESS ROAD. RCLE - AREA 1,2.3,4, OVERSPILL AND NTU GERS ALONG THE ENTIRE ROUTE AT MUN DUTE TO BESTER TAXI RANK. RNATIVELY CITY BOULEVARD INTO LSIMBA AVENUE, L LEFT INTO IBULU AVENUE, RIGHT INTO LN E STREET TURN RIGHT INTO INGWE LANE, DNGWAJA STREET DOWN TO BRIDGE CIR' TO LNDLANZILANE AND RETURN ALONG T UMA ACCESS ROAD	DAD, T ZUMA ICIPAI EFT II VURN TURN Y RAN HE SA	AUTHORISED STOPS AND RETURN ON THIS NTO UFUDU ROAD, RIGHT INTO NOGWAIA I CRESCENT, TURN RIGHT AT ROBOT TO I RIGHT INTO LMBABALA LANE, TURN RIGHT K THEN RIGHT INTO LNKUNZANA ROAD, TURN ARNE ROUIE IN REVERSE AND / OR RETURN
	PASSEN	RCLE - AREA 1,2,3,4, OVERSPILL AND NTU GERS ALONG ENTIRE ROUTE AT MUNICIPA DUTE TO BESTER TAXI RANK		



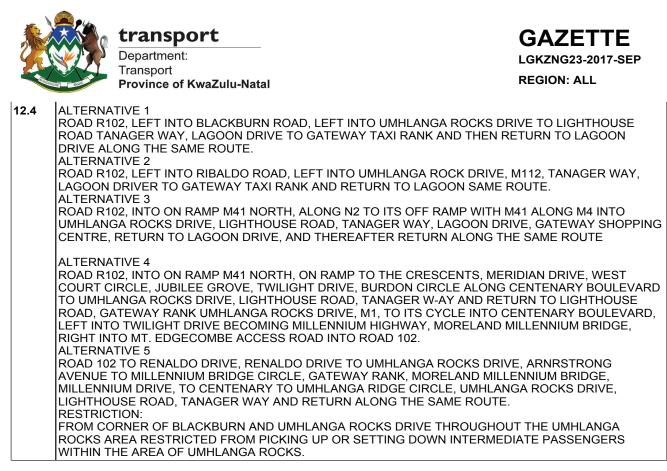
transport

GAZETTE LGKZNG23-2017-SEP

Transport Province of KwaZulu-Natal

REGION: ALL

12.2 2.1 FROM BESTERS RANK, ALONG NTUZUMA ACCESS ROAD INTO CITY BOULEVARD, TURN RIGHT INTO LQOLA ROAD BRIDGE CITY RANK AND ANY OF THE ROUTES THE LNNER CIRCLE ROUTES SET OUT IN L,2,3 AND 4, OVERSPILL AND MADIALA ROAD, TO M25 TO N2 TO N3 OFF RAMP ON KING CETSHWAYO HIGHWAY TO M31, JOSIAH GUMEDE STREET, ANDERSON STREET, STAN FIELD, DALES AVENUE COMPTON STREET KINGS ROAD, CROMPTON STREET TO SHEPSTONE ROAD, OTTO VOLEK ROAD, ESCORN ROAD TO M19 AND RETURN ALONG THE SAME ROUTES IN THE REVERSE DIRECTION PICK UP PASSENGERS ON KINGS ROAD ON OUR RETURN BACK 2.2 ALTERNATIVELY BESTERS RANK CORNER OF NTUZUMA ACCESS ROAD AND M25 RIGHT INTO MR577, HLANDI DRIVE RIGHT INTO N2, RIGHT INTO OFF RAMP ON N2, RIGHT UMGENI ROAD M19, ALONG M19 TURN RIGHT INTO BLAIR ATHOLL ROAD (M32), INTO SHEPSTONE ROAD, OR LEFT INTO CHELSEA AVENUE, LEFT INTO ESCOM ROAD, RIGHT INTO ST. JOHNS AVENUE, RIGHT INTO OLD MAIN ROAD, LEFT INTO CROMPTON ROAD, RIGHT INTO HILL STREET AND PROCEED TO THE END POINT DIRECT AND RETURN ALONG THE ABOVE ROUTES INTO OLD MAIN ROAD. INTO RICHMOND ROAD. RIGHT INTO ALEXANDER. ROAD, LEFT INTO ALBERT STREET, RIGHT INTO MALCOLM ROAD, RIGHT INTO CIRCLE ROAD, INTO KYALAMI ROAD, RIGHT INTO ALEXANDER ROAD, TO THE END OF ALEXANDER ROAD DIRECT AND RFTURN 2.3 ALTERNATIVELY FROM BESTERS RANK, CORNER OF NTUZUMA ACCESS ROAD AND M25 TURN RIGHT INTO M21 MADLALA ROAD, ALONG ROAD ALSO KNOWN AS LNANDA ROAD, TURN LEFT ONTO DLTMISANI MAKHAYE (MR577) ROAD TO EXCESS JUNCIION WYEBANK ROAD LNTO WYEBANK ROAD BECOMING DUNKELMAN ROAD AND BECOMING AUTO FLICK CROSSING WITH QASHANA KHUZWAYO ROAD BECOMING OTTO VOLEK ROAD TO M19 OFF RAMP M19 TO PINETOWN THEN FROM PINETOWN TURN RIGHT INTO BLAIR ATHOLL ROAD (M32) INTO SHEPSTONE ROAD (M32) OR LEFT INTO CHELSEA AVENUE, RIGHT INTO OLD MAIN ROAD, LEFT INTO CROMPTON ROAD, RIGHT INTO HILL STREET AND PROCEED TO ITS END POINT DIRECT AND RETURN. RESTRICTIONS FROM ENTRANCE INTO M25 FROM RANK NO PASSENGERS TO BE PICKED UP THEREAFTER UNTIL PINETOWN, THEN ONLY PASSENGERS BEING SET DOWN AND ON THE RETURN TRIP TO ITS JOURNEY ONLY PASSENGERS FOR BESTERS TO BE PICKED UP AND NO PASSENGERS TO BE SET DOWN UNTIL TIRE M25 WITH ITS JUNCTION OF NTUZUMA ACCESS ROAD IS REACHED. FROM BESTER TAXI RANK (RANK NO.403), CORNER OF NTUZUMA ACCESS ROAD AND M25 (KWAMASHU HIGHWAY), INTO INDUSTRIAL PACK ROAD, RIGHT INTO ABERDARE DRIVE INTO HUNSLET 12.3 DRIVE TO JUNCTION WITH M25, INTO PHOENIX HIGHWAY, ALONG PHOENIX HIGHWAY TO ITS JUNCTION WITH R102 ALONG R102 INTO J G CHAMPION STREET, TO GOSPEL HURBANS STREET, RIGHT INTO WICK STREET AND LEFT INTO ISLAND STREET TAXI RANK AND RETURN ALONG THE SAME ROUTE.



		transport Department: Transport Province of KwaZulu-Natal		GAZETTE LGKZNG23-2017-SEP REGION: ALL
1)	Application N	lumber: APP0042140	2)	Gazette Number: LGKZNG23-2017-SEP
3)	Applicant: M ID NO. 60070 Association:		4)	Applicant Address: 10 IMFINGO GROVE KWAMASHU KWAZULU NATAL
				4360
5)	Existing Lice ID NO. NOT A	nce Holder: NOT APPLICABLE APPLICABLE	6)	Existing Licence Holder Address: NOT APPLICABLE
7)	Type of appli	cation: ADD AUTHORISATIONS/ROUTES	8)	Operating Licence Number: LGKZN1403000985
9)	Vehicle Type	: MINIBUS	10)	1 X 15 (SEATED) + 0 (STANDING)
11)	Region: GRE	ATER NORTH		
12.1	CORNER RANK ON INNER CII PASSENG SAME RO 1.2 ALTEF BRIDGE C STREET L BHEJANE INTO UNC RIGHT IN TO NTUZI INNER CII PASSENG	BOULEVARD ROAD, INTO BOULEVARD RC , ALONG NTUZUMA ACCESS ROAD. RCLE - AREA 1,2.3,4, OVERSPILL AND NTU. BERS ALONG THE ENTIRE ROUTE AT MUN UTE TO BESTER TAXI RANK. RNATIVELY CITY BOULEVARD INTO LSIMBA AVENUE, L .EFT INTO IBULU AVENUE, RIGHT INTO LN STREET TURN RIGHT INTO INGWE LANE, DNGWAJA STREET DOWN TO BRIDGE CIRY	DAD, T ZUMA ICIPAI EFT II VURN TURN Y RAN THE SA ZUMA	AUTHORISED STOPS AND RETURN ON THIS NTO UFUDU ROAD, RIGHT INTO NOGWAIA I CRESCENT, TURN RIGHT AT ROBOT TO I RIGHT INTO LMBABALA LANE, TURN RIGHT K THEN RIGHT INTO LNKUNZANA ROAD, TURN ARNE ROUIE IN REVERSE AND / OR RETURN ACCESS ROAD PICKUP AND DROP



transport

Department: Transport **Province of KwaZulu-Natal** GAZETTE LGKZNG23-2017-SEP

REGION: ALL

12.2 2.1 FROM BESTERS RANK, ALONG NTUZUMA ACCESS ROAD INTO CITY BOULEVARD, TURN RIGHT INTO LQOLA ROAD BRIDGE CITY RANK AND ANY OF THE ROUTES THE LNNER CIRCLE ROUTES SET OUT IN L,2,3 AND 4, OVERSPILL AND MADIALA ROAD, TO M25 TO N2 TO N3 OFF RAMP ON KING CETSHWAYO HIGHWAY TO M31, JOSIAH GUMEDE STREET, ANDERSON STREET, STAN FIELD, DALES AVENUE COMPTON STREET KINGS ROAD, CROMPTON STREET TO SHEPSTONE ROAD, OTTO VOLEK ROAD, ESCORN ROAD TO M19 AND RETURN ALONG THE SAME ROUTES IN THE REVERSE DIRECTION PICK UP PASSENGERS ON KINGS ROAD ON OUR RETURN BACK 2.2 ALTERNATIVELY BESTERS RANK CORNER OF NTUZUMA ACCESS ROAD AND M25 RIGHT INTO MR577, HLANDI DRIVE RIGHT INTO N2, RIGHT INTO OFF RAMP ON N2, RIGHT UMGENI ROAD M19, ALONG M19 TURN RIGHT INTO BLAIR ATHOLL ROAD (M32), INTO SHEPSTONE ROAD, OR LEFT INTO CHELSEA AVENUE, LEFT INTO ESCOM ROAD, RIGHT INTO ST. JOHNS AVENUE, RIGHT INTO OLD MAIN ROAD, LEFT INTO CROMPTON ROAD, RIGHT INTO HILL STREET AND PROCEED TO THE END POINT DIRECT AND RETURN ALONG THE ABOVE ROUTES INTO OLD MAIN ROAD. INTO RICHMOND ROAD. RIGHT INTO ALEXANDER ROAD, LEFT INTO ALBERT STREET, RIGHT INTO MALCOLM ROAD, RIGHT INTO CIRCLE ROAD, INTO KYALAMI ROAD, RIGHT INTO ALEXANDER ROAD, TO THE END OF ALEXANDER ROAD DIRECT AND RETURN 2.3 ALTERNATIVELY FROM BESTERS RANK, CORNER OF NTUZUMA ACCESS ROAD AND M25 TURN RIGHT INTO M21 MADLALA ROAD, ALONG ROAD ALSO KNOWN AS LNANDA ROAD, TURN LEFT ONTO DLTMISANI MAKHAYE (MR577) ROAD TO EXCESS JUNCIION WYEBANK ROAD LNTO WYEBANK ROAD BECOMING DUNKELMAN ROAD AND BECOMING AUTO FLICK CROSSING WITH QASHANA KHUZWAYO ROAD BECOMING OTTO VOLEK ROAD TO M19 OFF RAMP M19 TO PINETOWN THEN FROM PINETOWN TURN RIGHT INTO BLAIR ATHOLL ROAD (M32) INTO SHEPSTONE ROAD (M32) OR LEFT INTO CHELSEA AVENUE, RIGHT INTO OLD MAIN RÒAD, LEFT INTO CROMPTON RÒAD, RIGHT INTO HILL STREET AND PROCEED TO ITS END POINT DIRECT AND RETURN. RESTRICTIONS FROM ENTRANCE INTO M25 FROM RANK NO PASSENGERS TO BE PICKED UP THEREAFTER UNTIL PINETOWN, THEN ONLY PASSENGERS BEING SET DOWN AND ON THE RETURN TRIP TO ITS JOURNEY ONLY PASSENGERS FOR BESTERS TO BE PICKED UP AND NO PASSENGERS TO BE SET DOWN UNTIL TIRE M25 WITH ITS JUNCTION OF NTUZUMA ACCESS ROAD IS REACHED. 12.3 FROM BESTER TAXI RANK (RANK NO.403), CORNER OF NTUZUMA ACCESS ROAD AND M25 (KWAMASHU HIGHWAY), INTO INDUSTRIÁL PACK ROAD, RIGHT INTO ABERDARE DRIVE INTO HUNSLET DRIVE TO JUNCTION WITH M25, INTO PHOENIX HIGHWAY, ALONG PHOENIX HIGHWAY TO ITS JUNCTION WITH R102 ALONG R102 INTO J G CHAMPION STREET, TO GOSPEL HURBANS STREET, RIGHT INTO WICK STREET AND LEFT INTO ISLAND STREET TAXI RANK AND RETURN ALONG THE SAME ROUTE.



transport

Department: Transport **Province of KwaZulu-Natal**

GAZETTE

LGKZNG23-2017-SEP

REGION: ALL

12.4 ALTERNATIVE 1 ROAD R102, LEFT INTO BLACKBURN ROAD, LEFT INTO UMHLANGA ROCKS DRIVE TO LIGHTHOUSE ROAD TANAGER WAY, LAGOON DRIVE TO GATEWAY TAXI RANK AND THEN RETURN TO LAGOON DRIVE ALONG THE SAME ROUTE. **ALTERNATIVE 2** ROAD R102, LEFT INTO RIBALDO ROAD, LEFT INTO UMHLANGA ROCK DRIVE, M112, TANAGER WAY, LAGOON DRIVER TO GATEWAY TAXI RANK AND RETURN TO LAGOON SAME ROUTE. ALTERNATIVE 3 ROAD R102, INTO ON RAMP M41 NORTH, ALONG N2 TO ITS OFF RAMP WITH M41 ALONG M4 INTO UMHLANGA ROCKS DRIVE, LIGHTHOUSE ROAD, TANAGER WAY, LAGOON DRIVE, GATEWAY SHOPPING CENTRE, RETURN TO LAGOON DRIVE, AND THEREAFTER RETURN ALONG THE SAME ROUTE ALTERNATIVE 4 ROAD R102, INTO ON RAMP M41 NORTH, ON RAMP TO THE CRESCENTS, MERIDIAN DRIVE, WEST COURT CIRCLE, JUBILEE GROVE, TWILIGHT DRIVE, BURDON CIRCLE ALONG CENTENARY BOULEVARD TO UMHLANGA ROCKS DRIVE, LIGHTHOUSE ROAD, TANAGER W-AY AND RETURN TO LIGHTHOUSE ROAD, GATEWAY RANK UMHLANGA ROCKS DRIVE, M1, TO ITS CYCLE INTO CENTENARY BOULEVARD, LEFT INTO TWILIGHT DRIVE BECOMING MILLENNIUM HIGHWAY, MORELAND MILLENNIUM BRIDGE, RIGHT INTO MT. EDGECOMBE ACCESS ROAD INTO ROAD 102. **ALTERNATIVE 5** ROAD 102 TO RENALDO DRIVE, RENALDO DRIVE TO UMHLANGA ROCKS DRIVE, ARNRSTRONG AVENUE TO MILLENNIUM BRIDGE CIRCLE, GATEWAY RANK, MORELAND MILLENNIUM BRIDGE, MILLENNIUM DRIVE, TO CENTENARY TO UMHLANGA RIDGE CIRCLE, UMHLANGA ROCKS DRIVE, LIGHTHOUSE ROAD, TANAGER WAY AND RETURN ALONG THE SAME ROUTE. **RESTRICTION:** FROM CORNER OF BLACKBURN AND UMHLANGA ROCKS DRIVE THROUGHOUT THE UMHLANGA ROCKS AREA RESTRICTED FROM PICKING UP OR SETTING DOWN INTERMEDIATE PASSENGERS WITHIN THE AREA OF UMHLANGA ROCKS.

	transport Department: Transport Province of KwaZulu-Natal		GAZETTE LGKZNG23-2017-SEP REGION: ALL
1)	Application Number: APP0047448	2)	Gazette Number: LGKZNG23-2017-SEP
3)	Applicant: NA KHUMALO ID NO. 5408235328085 Association: OSIZWENI UTRECHT B.TAXI ASSOCIATION	4)	Applicant Address: P O BOX 77162 OSIZWENI KWAZULU-NATAL 2952
5)	Existing Licence Holder: NOT APPLICABLE ID NO. NOT APPLICABLE	6)	Existing Licence Holder Address: NOT APPLICABLE
7)	Type of application: ADD AUTHORISATIONS/R	OUTES 8)	Operating Licence Number: LGKZN0103000262
9)	Vehicle Type: MINIBUS	10)	1 X 15 (SEATED) + 0 (STANDING)
11)	Region: AMAJUBA		
12.1	PASSENGERS, REACH THE PLACE CALLEI	D NINE MILES, I ROP UP PASSE	BI STREET TURN LEFT INTO P483, PICK UP PICK UP PASSENGERS, PASS MADADENI NGERS, RIGHT TO ALLEN STREET, LEFT TO

		transport Department: Transport Province of KwaZulu-Natal		GAZETTE LGKZNG23-2017-SEP REGION: ALL
1)	Application I	Number: APP0047449	2)	Gazette Number: LGKZNG23-2017-SEP
3)	Applicant: N. ID NO. 54082 Association: ASSOCIATIO	35328085 OSIZWENI UTRECHT B.TAXI	4)	Applicant Address: P O BOX 77162 OSIZWENI KWAZULU-NATAL 2952
5)	Existing Lice ID NO. NOT A	nce Holder: NOT APPLICABLE APPLICABLE	6)	Existing Licence Holder Address: NOT APPLICABLE
7)	Type of appl	ication: ADD AUTHORISATIONS/ROUTES	8)	Operating Licence Number: LGKZN0103000259
9)	Vehicle Type	: MINIBUS	10)	1 X 14 (SEATED) + 0 (STANDING)
11)	Region: AMA	JUBA		
12.1	PASSENC	GERS, REACH THE PLACE CALLED NINE M	IILES, I PASSE	DBI STREET TURN LEFT INTO P483, PICK UP PICK UP PASSENGERS, PASS MADADENI NGERS, RIGHT TO ALLEN STREET, LEFT TO

2			transport Department: Transport Province of KwaZulu-Natal		GAZETTE LGKZNG23-2017-SEP REGION: ALL
1)	Ар	plication N	Number: APP0047773	2)	Gazette Number: LGKZNG23-2017-SEP
3)	ID As	plicant: N NO. 53020 sociation: SOCIATIO	175183082 COPSVILLE ALLANDALE TAXI	4)	Applicant Address: 5 FODEN PLACE COPSVILLE, PMBURG KWA ZULU NATAL
					3201
5)			ence Holder: NOT APPLICABLE APPLICABLE	6)	Existing Licence Holder Address: NOT APPLICABLE
7)	-		ication: ADD AUTHORISATIONS/ROUTES	8)	Operating Licence Number: LGKZN0403000598
9)			: MINIBUS	10)	1 X 14 (SEATED) + 0 (STANDING)
11)		gion: UMO	GUNGUNDLOVU		
12.1	I	inbound			
		(greytown	etheni terminal along an unnamed road pick u road) proceed join chota motala proceed into nd turn left into freedom square terminal. drop	church	
		outbound			
		up passen		motala	urn left to murphy, turn right to church street pick turn right to mr6 (greytown road)proceed and turn ssengers and pick passengers.
		alternative	routes:		
		inbound			
		mhlabunzi left amethy		le turn	l turn right to p25 becoming baynes drift (chief right to lazurus right to triumph, right to alabaster, ambatha (greytown road), left chota motala
		mhlabunzi	etheni terminal along an unnamed road proce ma) turn right to manning road, turn right to ea quare terminal.		l turn right tp p25 becoming baynes drift (chief et and turn left to church street and turn left
		mhlabunzi	etheni terminal along an unnamed road proce ma)turn right to manning join loop street (jabu eet and turn left to freedon square terminal.		I turn right to p25 becoming baynes drift (chief u street) turn right to boshoff street, turn left to
		alternative	routes: outbound		
		(bhambath to alabaste	er, turn left to triumph, turn left to lazarus, turn	nethys right to	t, turn right to satinspar, turn right amethyst,turn left
		street, join			ht to retief street,turn left to loop (jabu ndlovu) nzima road) bcoming p25 turn left to unnamed road
		from freed	om square terminal turn right to church street,	turn ri	ght to boshoff street, turn left to loop street (jabu n

			transport			GAZETTE
2	E		Department: Transport			LGKZNG23-2017-SEP
~	SUS SUKU	NE SUME	Province of KwaZulu-Natal			REGION: ALL
1)	Ар	plication N	lumber: APP0047774	2)	Gazette Number: LG	KZNG23-2017-SEP
3)	ID As	NO. 67101	COPSVILLE ALLANDALE TAXI	4)	Applicant Address: 34 FELDSPAR CRES COPSVILLE PIETERMARITZBURG 3201	
5)			nce Holder: NOT APPLICABLE APPLICABLE	6)	Existing Licence Hol NOT APPLICABLE	der Address:
7)	Ту	pe of appli	cation: ADD AUTHORISATIONS/ROUTES	8)	Operating Licence N LGKZN0403000194	umber:
9)	Ve	hicle Type	: MINIBUS	10)	1 X 15 (SEATED) + 0	(STANDING)
11)		gion: UMG	GUNGUNDLOVU			
12.1		inbound				
		(greytown	etheni terminal along an unnamed road pick u road) proceed join chota motala proceed into o nd turn left into freedom square terminal. drop	church	street, drop off passen	gers opposite asmals
		outbound				
		up passen	om square terminal turn left into langalibalele s gers opposite asmals proceed and join chota r med road leading to ezinketheni terminal.drop	motala	turn right to mr6 (greyte	own road)proceed and turn
		alternative	routes:			
		inbound				
		mhlabunzi left amethy	etheni terminal along an unnamed road proce ma) turn right to hanniville turn left to copesvill yst, left satinspar, left amethyst left copesville, church street,left freedom square terminal.	e turn	right to lazurus right to f	triumph, right to alabaster,
		mhlabunzi	etheni terminal along an unnamed road proced ma) turn right to manning road, turn right to ea quare terminal.			
		mhlabunzi	etheni terminal along an unnamed road procee ma)turn right to manning join loop street (jabu eet and turn left to freedon square terminal.			
		alternative	routes: outbound			
		(bhambath to alabaste	om square terminal turn right to church street l a) road turn right to copesville, turn right to an er, turn left to triumph, turn left to lazarus, turn ft (chief mhlabunzima road)becoming p25 turn	nethyst right to	t, turn right to satinspar, copesville turn right to	turn right amethyst,turn left hanniville,turn left to
		street, join	on square terminal turn right to church street, t manning road,turn left to baynes drift (chief m ezinketheni terminal.			
		from freed	om square terminal turn right to church street,	turn ri	ght to boshoff street, tur	n left to loop street (jabu n

			transport Department: Transport Province of KwaZulu-Natal		GAZETTE LGKZNG23-2017-SEP REGION: ALL
1)	Ар	plication I	Number: APP0047775	2)	Gazette Number: LGKZNG23-2017-SEP
3)	ID As	pplicant : R NO. 61110 sociation: SOCIATIC	95028089 COPSVILLE ALLANDALE TAXI	4)	Applicant Address: 41 GARNET CRESCENT COPESVILLE, PIETERMARITZBURG KWAZULU NATAL KWA-ZULU NATAL 3201
5)			ence Holder: NOT APPLICABLE APPLICABLE	6)	Existing Licence Holder Address: NOT APPLICABLE
7)	Ту	pe of appl	ication: ADD AUTHORISATIONS/ROUTES	8)	Operating Licence Number: LGKZN0403000011
9)	Ve	hicle Type	: MINIBUS	10)	1 X 13 (SEATED) + 0 (STANDING)
11)		gion: UMC	GUNGUNDLOVU		
12.1		inbound			
		(greytown	etheni terminal along an unnamed road pick u road) proceed join chota motala proceed into nd turn left into freedom square terminal. drop	church	
		outbound			
		up passen	om square terminal turn left into langalibalele ogers opposite asmals proceed and join chota amed road leading to ezinketheni terminal.drop	motala	turn left to murphy, turn right to church street pick turn right to mr6 (greytown road)proceed and turn assengers and pick passengers.
		alternative	e routes:		
		inbound			
		mhlabunzi	etheni terminal along an unnamed road proce ima) turn right to hanniville turn left to copesvill yst, left satinspar, left amethyst left copesville, church street,left freedom square terminal.	le turn	I turn right to p25 becoming baynes drift (chief right to lazurus right to triumph, right to alabaster, ambatha (greytown road), left chota motala
		mhlabunzi	etheni terminal along an unnamed road proce ima) turn right to manning road, turn right to ea quare terminal.		I turn right tp p25 becoming baynes drift (chief et and turn left to church street and turn left
		mhlabunzi	etheni terminal along an unnamed road proce ima)turn right to manning join loop street (jabu eet and turn left to freedon square terminal.		I turn right to p25 becoming baynes drift (chief u street) turn right to boshoff street, turn left to
		alternative	e routes: outbound		
		(bhambath to alabaste	er, turn left to triumph, turn left to lazarus, turn	nethys right to	t, turn right to satinspar, turn right amethyst,turn left
		street, join			ght to retief street,turn left to loop (jabu ndlovu) nzima road) bcoming p25 turn left to unnamed road
		from freed	om square terminal turn right to church street,	turn ri	ght to boshoff street, turn left to loop street (jabu n

×.		24	transnart			0 A 7ETTE
2			transport Department:			
2			Transport			LGKZNG23-2017-SEP REGION: ALL
	-SISUKU	SULLE SULLE	Province of KwaZulu-Natal			
1)	-	-	Number: APP0047776	2)	Gazette Number: LG	KZNG23-2017-SEP
3)	ID As	plicant: BE NO. 67120 sociation: SOCIATIO	65604088 COPSVILLE ALLANDALE TAXI	4)	Applicant Address: 20 BURNS RD HAYFIELDS, PMBUR KWA ZULU NATAL 3201	G
5)			nce Holder: NOT APPLICABLE APPLICABLE	6)	Existing Licence Hol NOT APPLICABLE	der Address:
7)	Ту	pe of appli	cation: ADD AUTHORISATIONS/ROUTES	8)	Operating Licence N LGKZN0403000954	umber:
9)	Ve	hicle Type	: MINIBUS	10)	1 X 15 (SEATED) + 0	(STANDING)
11)		gion: UMG	GUNGUNDLOVU			
12.1		inbound				
		(greytown	etheni terminal along an unnamed road pick u road) proceed join chota motala proceed into nd turn left into freedom square terminal. drop	church	street, drop off passen	gers opposite asmals
		outbound				
		up passen	om square terminal turn left into langalibalele s gers opposite asmals proceed and join chota med road leading to ezinketheni terminal.drop	motala	turn right to mr6 (greyte	own road)proceed and turn
		alternative	routes:			
		inbound				
		mhlabunzi left amethy	etheni terminal along an unnamed road proce ma) turn right to hanniville turn left to copesvill yst, left satinspar, left amethyst left copesville, church street,left freedom square terminal.	e turn	right to lazurus right to t	riumph, right to alabaster,
		mhlabunzi	etheni terminal along an unnamed road proce ma) turn right to manning road, turn right to ea quare terminal.			
		mhlabunzi	etheni terminal along an unnamed road proce ma)turn right to manning join loop street (jabu eet and turn left to freedon square terminal.			
		alternative	routes: outbound			
		(bhambath to alabaste	om square terminal turn right to church street a) road turn right to copesville, turn right to an er, turn left to triumph, turn left to lazarus, turn ft (chief mhlabunzima road)becoming p25 turn	nethys right to	t, turn right to satinspar, copesville turn right to	turn right amethyst,turn left hanniville,turn left to
		street, join	on square terminal turn right to church street, manning road,turn left to baynes drift (chief m ezinketheni terminal.			
		from freed	om square terminal turn right to church street,	turn ri	ght to boshoff street, tur	n left to loop street (jabu n

~	4		transport			GAZETTE
2			Department:			LGKZNG23-2017-SEP
4	CALCEDING.	MIE SAUR	Transport Province of KwaZulu-Natal			REGION: ALL
1)	Ap	plication N	Number: APP0047778	2)	Gazette Number: LG	KZNG23-2017-SEP
3)	ID As	plicant: Bl NO. 67120 sociation: SOCIATIO	65604088 COPSVILLE ALLANDALE TAXI	4)	Applicant Address: 20 BURNS RD HAYFIELDS, PMBUR KWA ZULU NATAL 3201	G
5)			ence Holder: NOT APPLICABLE APPLICABLE	6)	Existing Licence Hol NOT APPLICABLE	lder Address:
7)	Ту	pe of appli	ication: ADD AUTHORISATIONS/ROUTES	8)	Operating Licence N	umber: LKNKZN0114363
9)	Ve	hicle Type	: NOT AVAILABLE	10)	1 X 12 (SEATED) + 0	(STANDING)
11)	Re	gion: UMC	GUNGUNDLOVU			
12.1		inbound				
		(greytown	etheni terminal along an unnamed road pick u road) proceed join chota motala proceed into nd turn left into freedom square terminal. drop	church	street, drop off passen	gers opposite asmals
		outbound				
		up passen	om square terminal turn left into langalibalele s gers opposite asmals proceed and join chota amed road leading to ezinketheni terminal.drop	motala	turn right to mr6 (greyt	own road)proceed and turn
		alternative	routes:			
		inbound				
		mhlabunzi left amethy	etheni terminal along an unnamed road proce ma) turn right to hanniville turn left to copesvill yst, left satinspar, left amethyst left copesville, church street,left freedom square terminal.	e turn	right to lazurus right to	triumph, right to alabaster,
		mhlabunzi	etheni terminal along an unnamed road proce ma) turn right to manning road, turn right to ea quare terminal.			
		mhlabunzi	etheni terminal along an unnamed road proce ma)turn right to manning join loop street (jabu eet and turn left to freedon square terminal.			
		alternative	routes: outbound			
		(bhambath to alabaste	om square terminal turn right to church street na) road turn right to copesville, turn right to an er, turn left to triumph, turn left to lazarus, turn ft (chief mhlabunzima road)becoming p25 turn	nethys right to	t, turn right to satinspar copesville turn right to	, turn right amethyst,turn left hanniville,turn left to
		street, join	on square terminal turn right to church street, manning road,turn left to baynes drift (chief m ezinketheni terminal.			
		from freed	om square terminal turn right to church street,	turn ri	ght to boshoff street, tu	rn left to loop street (jabu n

			transport Department: Transport Province of KwaZulu-Natal			GAZETTE LGKZNG23-2017-SEP REGION: ALL
1)	Ар	plication N	Number: APP0047828	2)	Gazette Number: LGK	ZNG23-2017-SEP
3)	ID As	plicant: M NO. 67120 sociation: SOCIATIO	45385089 COPSVILLE ALLANDALE TAXI	4)	Applicant Address: 11 BRECCELA TERRA COPESVILLE PMB KWA-ZULU NATAL 3201	ANCE
5)			nce Holder: NOT APPLICABLE APPLICABLE	6)	Existing Licence Hold	der Address:
7)			cation: ADD AUTHORISATIONS/ROUTES	8)	Operating Licence Νι LGKZN0403001144	ımber:
9)			: MINIBUS	10)	1 X 13 (SEATED) + 0 (STANDING)
11) 12.1		-	GUNGUNDLOVU			
	Region: UMGUNGUNDLOVU 1 inbound from ezinketheni terminal along an unnamed road pick up passengers and proceed along the road turn left to m (greytown road) proceed join chota motala proceed into church street, drop off passengers opposite asmals proceed and turn left into freedom square terminal. drop off passengers and pick up passengers. outbound from freedom square terminal turn left into langalibalele street turn left to murphy, turn right to church street pick up passengers opposite asmals proceed and join chota motala turn right to mr6 (greytown road)proceed and tur to an unnamed road leading to ezinketheni terminal.drop off passengers and pick passengers. alternative routes: inbound from ezinketheni terminal along an unnamed road proceed and turn right to p25 becoming baynes drift (chief mhlabunzima) turn right to hanniville turn left to copesville turn right to lazurus right to triumph, right to alabaster left amethyst, left satinspar, left amethyst left copesville, left bhambatha (greytown road), left chota motala becoming church street,left freedom square terminal. from ezinketheni terminal along an unnamed road proceed and turn right tp 25 becoming baynes drift (chief mhlabunzima) turn right to manning road, turn right to east street and turn left to church street and turn left freedom square terminal. from ezinketheni terminal along an unnamed road proceed and turn right to p25 becoming baynes drift (chief mhlabunzima) turn right to manning road, turn right to east street and turn left to church street and turn left freedom square terminal.					ing baynes drift (chief ing baynes drift (chief iumph, right to alabaster, ing baynes drift (chief iumph, right to alabaster, ing baynes drift (chief is treet and turn left
		from freed (bhambath to alabaste baynes dri from freed street, join	om square terminal turn right to church street na) road turn right to copesville, turn right to an er, turn left to triumph, turn left to lazarus, turn ft (chief mhlabunzima road)becoming p25 turn on square terminal turn right to church street, manning road,turn left to baynes drift (chief m ezinketheni terminal.	nethys right to 1 left to turn rig	t, turn right to satinspar, copesville turn right to l unnamed road leading t ht to retief street,turn lef	turn rīght amethyst,turn left hanniville,turn left to to ezinketheni terminal. īt to loop (jabu ndlovu)
		from freed	om square terminal turn right to church street,	turn ri	ght to boshoff street, turr	n left to loop street (jabu n

		transport Department: Transport Province of KwaZulu-Natal			GAZETTE LGKZNG23-2017-SEP REGION: ALL
1)	Application I	Number: APP0048056	2)	Gazette Number: LG	KZNG23-2017-SEP
Í I	D NO . 66010	TN GUMEDE 17921080 SIQALOKUHLE TAXI ASSOCIATION	4)	Applicant Address: P O BOX 130 TONGAAT KWAZULU NATAL	
				4400	
		ence Holder: NOT APPLICABLE APPLICABLE	6)	Existing Licence Hol NOT APPLICABLE	der Address:
		ication: ADD AUTHORISATIONS/ROUTES	8)	Operating Licence N LGKZN0903000202	
		: NOT AVAILABLE	10)	1 X 15 (SEATED) + 0	(STANDING)
<u> </u>	Region: ILEN				
12.1	TONGAAT	T TO KWAGWALA			
	PLEIN ST STREET, BURRY A BELVERD VILLAGE,	NGAAT TAXI RANK IN MARKET LANE RIGH REET, RIGHT TO CATHERINE STREET, LEF RIGHT TO MAHATMA GANDHI STREET, RIC ND TURN RIGHT TO MAHATMA GANDHI ST DERE CIRCLE, RIGHT TO UNNAMED ROAD LEFT TO GEMSTONE DRIVE, RIGHT TO BE R102, INTO TONGAAT TAXI RANK.	FT TO GHT TO REET AND R	UNNÁMED ROAD, RIG D EDMUND BURRY, R , LEFT TO SAUNDERS ETURN ON UNNAMEI	GHT TO BELVEDERE ETURN WITH EDMUND GCIRCLE, RIGHT TO D ROAD AT KWAGWALA
12.2	TONGAA	T TO EMAGWAVENI			
	GREYLAN RETURN UBHAMB/ TO SIYAB MAKELW/	NGAAT TAXI RANK IN MARKET LANE LEFT ID SAVE, RIGHT TO MSIKELWA MTHEMBU WITH INKOSI UBHAMBATHA STREET, LEFT ATHA STREET, RIGHT TO MAKHOSINI PLAC USA PLACE, LEFT TO SANDANEZWA STRE A MTHEMBU, RIGHT TO GREYLAND ROAD N TURN TO TONGAAT TAXI RANK.	STRE TOD CE, LE EET, R	ET, ÈIGHT TO INKOSI ERRICK DUBE STREE FT TO MSIKELWA MT IGHT TO GUGULETHI	UBHAMBATHA STREET, ET, LEFT TO INKOSI HEMBU STREET, RIGHT J CYCLE, LEFT TO
12.3	TONGAA	T TO BURBREEZE			
	OFFICE, F	NGAAT TAXI RANK IN MARKET LANE LEFT PASS TONGAAT SECONDARY SCHOOL, TU EZE SET DOWN PASSENGERS AND RETUR	IRN RI	GHT TO FAIRBREEZE	
12.4	TONGAA	T TO STARUM			
	LEFT TO	NGAAT TAXI RANK IN MARKET LANE LEFT VANROVA ROAD AND PROCEED TO STARI ON THE SAME ROUTE.			
12.5	TONGAA	Γ ΤΟ ΜΑΤΗΟLΑΜΝΥΑΜΑ			
	NOODSB TO MATH	NGAAT TAXI RANK IN MARKET LANE, LEF URG ROAD, LEFT AT KRUISFONTEIN PRIM OLAMNYAMA PAA MZINGEZWI HIGH SCHO PASSENGERS AND RETURN ON THE SAME	ARY S	CHOOL, CROSS THE JRN AROUND AT OGO	BRIDGE AND PROCEED

			transport Department: Transport Province of KwaZu	ılu-Natal		GAZETTE LGKZNG23-2017-SEP REGION: ALL
12.0	-		TO SONKOMBO			
		NOODSBI	JRG ROAD, PICK U	P PASSENGERS LEFT A		SS MONA BRIDGE, RIGHT
					AREA, PASS MWOLOKOHL PRIMARY SCHOOL AND R	ETURN ALONG THE SAME
12.	7	TONGAAT	TO KWAGWALA			
		STATION,	TURN RIGHT AND		[.] TO R102 (GOPALLAL HUI EED TO KWAGWALA SET AME ROUTE.	

	transport Department: Transport Province of KwaZulu-Natal		GAZETTE LGKZNG23-2017-SEP REGION: ALL	
1)	Application Number: APP0048601	2)	Gazette Number: LGKZNG23-2017-SEP	
3)	Applicant: VN MHLONGO ID NO. 5004200417084 Association: VRYHEID TAXI ASSOCIATION	4)	Applicant Address: PO BOX 1548 VRYHEID KWAZULU NATAL 3100	
5)	Existing Licence Holder: NOT APPLICABLE ID NO. NOT APPLICABLE	6)	Existing Licence Holder Address: NOT APPLICABLE	
7)	Type of application: ADD AUTHORISATIONS/ROUTES	8)	Operating Licence Number: LGKZN0803000182	
9)	Vehicle Type: MINIBUS	10)	1 X 14 (SEATED) + 0 (STANDING)	
11)	Region: ZULULAND			
12.1	from Vryheid plaza taxi rank into stretch crescent road turn left into r69 left into p34/4 continue with the road into paulpietersburg proceed with r33, turn left into n2 continue with n2 turn left into piet ritief turn taxi rank and return as forward.			

	transport Department: Transport Province of KwaZulu-Natal		GAZETTE LGKZNG23-2017-SEP REGION: ALL
1)	Application Number: APP0048602	2)	Gazette Number: LGKZNG23-2017-SEP
3)	Applicant: TG NTSHANGASE ID NO. 4610270495080 Association: VRYHEID TAXI ASSOCIATION	4)	Applicant Address: P O BOX 1603 VRYHEID KWAZULU NATAL 3100
5)	Existing Licence Holder: NOT APPLICABLE ID NO. NOT APPLICABLE	6)	Existing Licence Holder Address: NOT APPLICABLE
7)	Type of application: ADD AUTHORISATIONS/R	OUTES 8)	Operating Licence Number: LGKZN0803000554
9)	Vehicle Type: MIDIBUS	10)	1 X 16 (SEATED) + 0 (STANDING)
11)	Region: ZULULAND		
12.1	I from Vryheid plaza taxi rank into stretch cresco paulpietersburg proceed with r33, turn left into as forward.	ent road turn left n2 continue with	into r69 left into p34/4 continue with the road into n2 turn left into piet ritief turn taxi rank and return

		transport Department: Transport Province of KwaZulu-Natal		GAZETTE LGKZNG23-2017-SEP REGION: ALL	
1)	Application N	lumber: APP0048603	2)	Gazette Number: LGKZNG23-2017-SEP	
3)	ID NO. 56021	MNGOMEZULU 30441080 VRYHEID TAXI ASSOCIATION	4)	Applicant Address: P O BOX 1630 EMONDLO VRYHEID KWAZULU- NATAL 3105	
5)	Existing Lice ID NO. NOT A	nce Holder: NOT APPLICABLE PPLICABLE	6)	Existing Licence Holder Address: NOT APPLICABLE	
7)	Type of appli	cation: ADD AUTHORISATIONS/ROUTES	8)	Operating Licence Number: LGKZN0803000478	
9)	Vehicle Type	MINIBUS	10)	1 X 15 (SEATED) + 0 (STANDING)	
11)	Region: ZULL	JLAND			
12.1	paulpieters	from Vryheid plaza taxi rank into stretch crescent road turn left into r69 left into p34/4 continue with the road into paulpietersburg proceed with r33, turn left into n2 continue with n2 turn left into piet ritief turn taxi rank and return as forward.			

		transport Department: Transport Province of KwaZulu-Natal		GAZETTE LGKZNG23-2017-SEP REGION: ALL	
1)	Application N	Number: APP0048604	2)	Gazette Number: LGKZNG23-2017-SEP	
3)	Applicant: N ID NO. 60081 Association:		4)	Applicant Address: P.O. BOX 1548 EMONDLO, VRYHEID KWAZULU-NATAL KWA-ZULU NATAL 3100	
5)	Existing Lice ID NO. NOT A	nce Holder: NOT APPLICABLE APPLICABLE	6)	Existing Licence Holder Address: NOT APPLICABLE	
7)	Type of appli	cation: ADD AUTHORISATIONS/ROUTES	8)	Operating Licence Number: LKNKZN015271	
9)	Vehicle Type	: NOT AVAILABLE	10)	1 X 15 (SEATED) + 0 (STANDING)	
11)	Region: ZUL	JLAND			
12.1	paulpieters	from Vryheid plaza taxi rank into stretch crescent road turn left into r69 left into p34/4 continue with the road into paulpietersburg proceed with r33, turn left into n2 continue with n2 turn left into piet ritief turn taxi rank and return as forward.			

			transport Department: Transport Province of KwaZulu-Natal		GAZETTE LGKZNG23-2017-SEP REGION: ALL	
1) 3)	Ap ID As	plicant: M NO. 70091	INANDA-CROSSROADS TAXI	2) 4)	Gazette Number: LGKZNG23-2017-SEP Applicant Address: P O BOX 43013 INANDA DURBAN KWA-ZULU NATAL 4309	
5)			ence Holder: NOT APPLICABLE APPLICABLE	6)	Existing Licence Holder Address: NOT APPLICABLE	
7)	Ту	pe of appli	ication: ADD AUTHORISATIONS/ROUTES	8)	Operating Licence Number: LGKZN1403000361	
9)			: MINIBUS	10)	1 X 15 (SEATED) + 0 (STANDING)	
11)			ATER NORTH			
12.1		FROM EM LEFT TO CURNICK PASSENG LEFT TO I DRIVE SE	108818 PICK UP PASSSENGERS, RIGHT TC NDLOVU HIGHWAY PICK UP PASSENGER) 1084 S, LEF PICK U T DO\ RIVE,	T TO NTOMBI BIKO STREET PICK UP P PASSENGERS, LEFT TO NTOMBI STREET, WN PASSENGERS, RIGHT TO ABERDARE JOIN MALANDELA ROAD, RIGHT TO	
12.2		FROM EM TO 10881 NDLOVU LEFT TO 2 PICK UP A MUSA RO	8 PICK UP PASSENGERS, RIGHT TÓ 10846 HIGHWAY PICK UP PASSENGERS, LEFT TĆ XOLANI MNGADI AVENUE PICK UP PASSEN	6 PICH D NTO NGER ALAN BULA	MBI BIKO STREET PICK UP PASSENGERS, S, LEFT TO NTOMBI STREET, LEFT TO M25 DELA ROAD SET DOWN PASSENGERS, JOIN ROAD, JOIN NTOKOZO ROAD INTO	
12.3	3 EMTSHEBHENI TO PHOENIX PLAZA FROM EMTSHEBHENI TAXI RANK INTO M25 (CURNICK NDLOVU HIGHWAY) PICK UP PASSENGERS, LEFT TO 108818 PICK UP PASSENGERS, RIGHT TO 108466 PICK UP PASSENGERS, LEFT TO CURNICK NDLOVU HIGHWAY PICK UP PASSENGERS, LEFT TO NTOMBI BIKO STREET PICK UP PASSENGERS, LEFT TO XOLANI MNGADI AVENUE PICK UP PASSENGERS, RIGHT TO JUBA BLOSE STREET PICK UP PASSENGERS, RIGHT TO PAT MARSHALL STREET, RIGHT TO FERN DRIVE, RIGHT TO FARNHAM DRIVE SET DOWN PASSENGERS, LEFT TO LENHAM DRIVE, LEFT TO PHOENIX HIGHWAY, RIGHT TO PARTHENON STREET, LEFT TO PANDORA STREET TO RANK 470 – 479 AND RETURN ON THE SAME ROUTE.					
12.4	L	FROM EM TO 10881 NDLOVU LEFT TO 2 R102, PAS HILLHEAD	8 PICK UP PASSENGERS, RIGHT TÒ 10846 HIGHWAY PICK UP PASSENGERS, LEFT TC XOLANI MNGADI AVENUE PICK UP PASSEN SS WHITEHOUSE, RIGHT TO SIPHOSETHU D DRIVE SET DOWN PASSENGERS TO GOL /N PASSENGERS, BACK TO R102, INTO N10	6 PICH D NTO NGER ROAE F COI	MBI BIKO STREET PICK UP PASSENGERS, S, LEFT TO NTOMBI STREET, LEFT TO M25, TO	

			transport Department: Transport Province of KwaZulu-Natal		GAZETTE LGKZNG23-2017-SEP REGION: ALL
1)	Ар	plication N	Number: APP0048668	2)	Gazette Number: LGKZNG23-2017-SEP
3)	ID As	NO. 70091	INANDA-CROSSROADS TAXI	4)	Applicant Address: P O BOX 43013 INANDA DURBAN KWA-ZULU NATAL 4309
5)	Ex ID	isting Lice NO. NOT A	nce Holder: NOT APPLICABLE APPLICABLE	6)	Existing Licence Holder Address: NOT APPLICABLE
7)	Ту	pe of appli	cation: ADD AUTHORISATIONS/ROUTES	8)	Operating Licence Number: LGKZN1403000008
9)	Ve	hicle Type	: MINIBUS	10)	1 X 15 (SEATED) + 0 (STANDING)
11)	Re	gion: GRE	ATER NORTH		
12.1		EMTSHEE	BHENI TO KWA MASHU HOSTEL		
		TO 108818 NDLOVU I LEFT TO 2 PICK UP A MUSA RO KWAMASI	B PICK UP PASSENGERS, RIGHT TO 10846 HIGHWAY PICK UP PASSENGERS, LEFT TO KOLANI MNGADI AVENUE PICK UP PASSEN AND SET DOWN PASSENGERS, LEFT TO M AD SET DOWN PASSENGERS, LEFT TO JA HU HOSTEL AND RETURN ON THE SAME F	6 PICH O NTO NGER IALAN BULA	OMBI BIKO STREET PICK UP PASSENGERS, IS, LEFT TO NTOMBI STREET, LEFT TO M25 IDELA ROAD SET DOWN PASSENGERS, JOIN A ROAD, JOIN NTOKOZO ROAD INTO
12.2	:	EMTSHEE	BHENI TO MOUNT EDGECOMBE		
		TO 108818 NDLOVU I LEFT TO X R102, PAS HILLHEAD	8 PICK UP PASSENGERS, RIGHT TO 10846 HIGHWAY PICK UP PASSENGERS, LEFT TO XOLANI MNGADI AVENUE PICK UP PASSEN SS WHITEHOUSE, RIGHT TO SIPHOSETHU D DRIVE SET DOWN PASSENGERS TO GOL N PASSENGERS, BACK TO R102, INTO N10	6 PICH D NTO NGER ROAE _F CO	MBI BIKO STREET PICK UP PASSENGERS, S, LEFT TO NTOMBI STREET, LEFT TO M25, TO
12.3		FROM EM TO 108818 NDLOVU I LEFT TO 2 PASSENG SET DOW	8 PICK UP PASSENGERS, RIGHT TÒ 10846 HIGHWAY PICK UP PASSENGERS, LEFT TO XOLANI MNGADI AVENUE PICK UP PASSEI GERS, RIGHT TO PAT MARSHALL STREET, IN PASSENGERS, LEFT TO LENHAM DRIVE	6 PICH O NTO NGER RIGHT E, LEFT	OMBI BIKO STREET PICK UP PASSENGERS, S, RIGHT TO JUBA BLOSE STREET PICK UP T TO FERN DRIVE, RIGHT TO FARNHAM DRIVE

			transport Department: Transport Province of KwaZulu-Natal		GAZETTE LGKZNG23-2017-SEP REGION: ALL
1)	Ap	plication N	lumber: APP0048669	2)	Gazette Number: LGKZNG23-2017-SEP
3)	Ap ID As	plicant: TE NO. 72081	3 DLAMINI 25686081 INANDA-CROSSROADS TAXI	4)	Applicant Address: 123 LINNET ROAD WOODHAVEN PARK MONTCLAIR KWAZULU NATAL 4006
5)			nce Holder: NOT APPLICABLE APPLICABLE	6)	Existing Licence Holder Address: NOT APPLICABLE
7)	Тур	pe of appli	cation: ADD AUTHORISATIONS/ROUTES	8)	Operating Licence Number: LGKZN1403000657
9)		hicle Type		10)	1 X 15 (SEATED) + 0 (STANDING)
11) 12.1		-	ATER NORTH BHENI TO KWA MASHU HOSTEL		
		TO 108818 NDLOVU I LEFT TO X PICK UP A MUSA RO	3 PICK UP PASSENGERS, RIGHT TO 10846 HIGHWAY PICK UP PASSENGERS, LEFT T(KOLANI MNGADI AVENUE PICK UP PASSEI	6 PICH O NTO NGER 1ALAN ABULA	MBI BIKO STREET PICK UP PASSENGERS, S, LEFT TO NTOMBI STREET, LEFT TO M25 DELA ROAD SET DOWN PASSENGERS, JOIN ROAD, JOIN NTOKOZO ROAD INTO
12.2	.2 EMTSHEBHENI TO MOUNT EDGECOMBE FROM EMTSHEBHENI TAXI RANK INTO M25 (CURNICK NDLOVU HIGHWAY) PICK UP PASSENGERS LE TO 108818 PICK UP PASSENGERS, RIGHT TO 108466 PICK UP PASSENGERS, LEFT TO CURNICK NDLOVU HIGHWAY PICK UP PASSENGERS, LEFT TO NTOMBI BIKO STREET PICK UP PASSENGERS, LEFT TO XOLANI MNGADI AVENUE PICK UP PASSENGERS, LEFT TO NTOMBI STREET, LEFT TO M25, R102, PASS WHITEHOUSE, RIGHT TO SIPHOSETHU ROAD SET DOWN PASSENGERS, LEFT TO HILLHEAD DRIVE SET DOWN PASSENGERS TO GOLF COURSE DRIVE, LEFT TO SIPHOSETHU ROAD SET DOWN PASSENGERS, BACK TO R102, INTO N103 ON STREET TAXI RANK AND RETURN ON THE SAME ROUTE.				K UP PASSENGERS, LEFT TO CURNICK MBI BIKO STREET PICK UP PASSENGERS, S, LEFT TO NTOMBI STREET, LEFT TO M25, TO O SET DOWN PASSENGERS, LEFT TO URSE DRIVE, LEFT TO SIPHOSETHU ROAD
12.3		FROM EM TO 108818 NDLOVU I LEFT TO 3 PASSENG SET DOW	3 PICK UP PASSENGERS, RIGHT TO 10846 HIGHWAY PICK UP PASSENGERS, LEFT TO KOLANI MNGADI AVENUE PICK UP PASSEI ERS, RIGHT TO PAT MARSHALL STREET, N PASSENGERS, LEFT TO LENHAM DRIVE	6 PICH O NTO NGER RIGH ⁻ E, LEF	MBI BIKO STREET PICK UP PASSENGERS, S, RIGHT TO JUBA BLOSE STREET PICK UP T TO FERN DRIVE, RIGHT TO FARNHAM DRIVE

		transport Department: Transport Province of KwaZulu-Natal		GAZETTE LGKZNG23-2017-SEP REGION: ALL
1)	Application I	Number: APP0048879	2)	Gazette Number: LGKZNG23-2017-SEP
3)	Applicant: R ID NO. 61110 Association: ASSOCIATIC	95028089 COPSVILLE ALLANDALE TAXI	4)	Applicant Address: 41 GARNET CRESCENT COPESVILLE, PIETERMARITZBURG KWAZULU NATAL KWA-ZULU NATAL 3201
5)	Existing Lice ID NO. NOT /	ence Holder: NOT APPLICABLE APPLICABLE	6)	Existing Licence Holder Address: NOT APPLICABLE
7)	Type of appl	ication: ADD AUTHORISATIONS/ROUTES	8)	Operating Licence Number: LGKZN0403001773
9)	Vehicle Type	: MINIBUS	10)	1 X 15 (SEATED) + 0 (STANDING)
11) 12.1		GUNGUNDLOVU		
	ALONG T INTO CHU FREEDON OUTBOUI FROM FR MURPHY JOIN CHC UNNNAM PASSENC ALTERNA FROM EZ BECOMIN COPESVI	HE ROAD TURN LEFT TO MR6 (GREYTOW JRCH STREET, DROP OFF PASSENGERS O M SQUIRE TERMINAL. DROP OFF PASSENG ND EEDOM SQUIRE TERMINAL TURN LEFT IN TURN RIGHT TO CHURCH STREETP[ICK U DTA MOTALATURN RIGHT TO MR6 (GREYT ED ROAD LEEDING TO EZINKETHENI TERM GERS. NTIVE ROUTES: INBOUND INKETHENI TERMINAL ALONG AN UNNNAM IG BAYNES DRIFT(CHIEF MHLABUNZIMA)	N ROA PPOS GERS TO LA P PAS OWN /INAL. /INAL. /IED R TURN RIUMI	NGALIBALELE STREET TURN LEFT TO SENGERS OPPOSITE ASMALS PROCEED AND ROAD) PROCEED AND TURN RIGHT TO AN . DROP OFF PASSENGERS AND PICK OAD PROCEED AND TURN RIGHT TO P25 RIGHT TO HANNIVILLE TURN LEFT TO PH, RIGHT TO ALIBASTER, LEFT AMETHYST,
	FROM EZ BECOMIN EAST STF FROM EZ BECOMIN JABU NDI LEFT TO FROM EZ BECOMIN JABU NDI TURN LEI ALTERNA FROM FR TURN RIC AMETHYS TURN LEI HANNIVIL	INKETHENI TERMINAL ALONG AN UNNNAM IG BAYNES DRIFT(CHIEF MHLABUNZIMA) LOVU STREET) TURN RIGHT TO RETIEF ST FREEDOM SQUIRE TERMINAL INKETHENI TERMINAL ALONG AN UNNNAM IG BAYNES DRIFT(CHIEF MHLABUNZIMA) LOVU STREET) TURN RIGHT TO BOSCHOF FT TO FREEDOM SQUIRE TERMINAL. ATIVE ROUTES :OUTBOUND IEEDOM SQUIRE TERMINAL TURN RIGHT T GHT TO GREYTOWN (BHAMBATHA) ROAD ST, TURN RIGHT TO SATINSPAR,TURN RIG FT TO TRIUMPH, TURN LEFT TO LAZARUS, I.LE, TURN LEFT TO BAYNES DRIFT(CHIEF IAMED ROADLEADING TO EZINKETHENI TE	AED R TURN TAND AED R TURN REET AED R TURN F STR TURN F STR TURN TURN HT TCN MHLA ERMIN	OAD PROCEED AND TURN RIGHT TO P25 RIGHT TO MANNING RD, TURN RIGHT TO TURN LEFT TO FREEDOM SQUIRE TERMINAL OAD PROCEED AND TURN RIGHT TO P25 RIGHT TO MANNING JOIN LOOP STREET (TURN LEFT TO CHURCH STREETAND TURN OAD PROCEED AND TURN RIGHT TO P25 RIGHT TO MANNING, JOIN LOOP STREET (EET TURN LEFT TO CHURCH STREET AND URCH STREET BECOMING CHOTA MOTALA RIGHT TO COPESVILLE, TURN RIGHT TO O AMETHYST, TURN LEFT TO ALABASTER, IRIGHT TO COPESVILLE TURN RIGHT TO BUNZIMA ROAD) BECOMING P25 TURN LEFT
		FT TO MANNIN	2 011	

			transport Department: Transport		GAZETTE LGKZNG23-2017-SEP)
	ALL SISTERIA	E SUM	Province of KwaZulu-Natal		REGION: ALL	
1)	Ар	plication N	Number: APP0048891	2)	Gazette Number: LGKZNG23-2017-SEP	
3)	ID As⊧	plicant: VI NO. 55022 sociation: SOCIATIO	65125088 COPSVILLE ALLANDALE TAXI	4)	Applicant Address: 35 GOGAS RD RAISETHORPE PMURG KWA-ZULU NATAL 3201	
5)		•	nce Holder: NOT APPLICABLE APPLICABLE	6)	Existing Licence Holder Address: NOT APPLICABLE	
7)	Ту	pe of appli	cation: ADD AUTHORISATIONS/ROUTES	8)	Operating Licence Number: LGKZN0403001208	
9)	Ve	hicle Type	: MINIBUS	10)	1 X 15 (SEATED) + 0 (STANDING)	
11)	Re	gion: UMC	GUNGUNDLOVU			
12.1		COPESVI	LLE (VIA ORIENT HEIGHTS)			
		INBOUND HANNIVIL	LE TERMINUS (KPR0150) TO FREEDOM SC	QUARE	E TERMINAL NO.2- CHURCH (KPC0001)	
		COPESVI	LE, COPESVILLE, LAZARUS, TRIUMPH, AL/ LLE, BHAMBATHA (GREYTOWN), AQUARIU VN), BHAMBATHA (GREYTOWN), CHURCH.	S, BRI	FER, AMETHYST, SATINSPAR, AMETHYST, IXHAM, MANUEL, KHAN, CHOTA MOTALA (C)LD
			ND /I SQUARE TERMINAL NO.2-OFF CHURCH ((KPC0	001) TO HANNIVILE TERMINUS (KPR0150)	
		MOTALA (/, CHURCH, BHAMBATHA (GREYTOWN), CH TINSPAR, AMETHYST, ALABASTER, TRIUMF	
12.2		COPESVI	LLE (VIA DUNVERIA)			
		INBOUND HANNIVIL		QUARE	E TERMINAL NO.2- OFF CHURCH (KPC0001)	
		COPSVILI BRIXHAM		TALA	(OLD GREYTOWN), ALLANDALE, PLYMOUT SVILLE, AMETHYST, SATINSPAR, AMETHYS	



		transport Department: Transport Province of KwaZulu-Natal	GAZETTE LGKZNG23-2017-SEP REGION: ALL
12.4	EZINKETI	HENI	
	INBOUND EZINKETI) HENI TERMINUS (KPR0196) TO FREEDOM SQUARE TERMINAL NO.2-0	OFF CHURCH (KPC0001)
	ROUTE UNNAME	D ROAD, MR6, BHAMBATHA (GREYTOWN), CHURCH.	
		ND M SQUARE TERMINAL NO.2-OFF CHURCH (KPC0001) TO OLD MARKE ARKET), MURPHY, CHURCH, BHAMBATHA (GREYTOWN), MR6, UNNAM	
	ALTERNA	ATE ROUTE	
	INBOUND)	
		MED ROAD, P25, HANNIVILLE, COPESVILLE, LAZARUS, TRIUMPH, ALA AR, AMETHYST, COPESVILLE, BHAMBATHA (GREYTOWN), CHURCH.	BASTER, AMETHYST,
	B. UNNAN	MED ROAD, P25, BAYENS DRIFT (CHIEF MHLABUNZIMA), MANNING, E	AST, CHURCH.
	C.UNNAM	IED ROAD, P25, BAYENS DRIFT (CHIEF MHLABUNZIMA), MANNING, L	DOP, RETIEF, CHURCH.
	D. UNNA	MED ROAD, P25, BAYENS DRIFT (CHIEF MHLABUNZIMA), MANNING, L	OOP, BOSHOFF, CHURCH.
	ОИТВОИ	ND	
		ARKET, LANGALIBALELE (LONGMARKET), MURPHY, CHURCH, BHAN ILLE, AMETHYST, ALABASTER, TRIUMPH, LAZARUS, COPESVILLE, HA	
		ARKET, LANGALIBALELE (LONGMARKET), EAST, MANNING, BAYENS NZIMA), P25, UNNAMED ROAD.	DRIFT (CHIEF
		IARKET, LANGALIBALELE (LONGMARKET), MURPHY, CHURCH, EAST, IHLABUNZIMA), P25, UNNAMED ROAD.	MANNING, BAYENS DRIFT
		IARKET, LANGALIBALELE (LONGMARKET), MURPHY, CHURCH, BOSSI HIEF MHLABUNZIBA), P25, UNNAMED ROAD.	HOFF, MANNING, BAYENS

			transport Department: Transport Province of KwaZulu-Natal			GAZETTE LGKZNG23-2017-SEP REGION: ALL
1)	-	•	lumber: APP0048937	2)	Gazette Number: LG	KZNG23-2017-SEP
3)	ID I	NO. 46121 sociation:	º MABASO 45457089 MANDINI-SUNDUMBILI AND TUGELA TAXI	4)	Applicant Address: P.O. BOX 4651 SUNDUMBILI	
	-				4491	
5)			nce Holder: NOT APPLICABLE APPLICABLE	6)	Existing Licence Hol NOT APPLICABLE	der Address:
7)	Ту	pe of appli	cation: ADD AUTHORISATIONS/ROUTES	8)	Operating Licence N LGKZN0903000017	umber:
9)	Vel	hicle Type	: MINIBUS	10)	1 X 15 (SEATED) + 0	(STANDING)
11)	Re	gion: ILEN	IBE			
12.1		REACH IN MANDENI NOTE: TO	NDENI TAXI RANK RIGHT TO P459, AND RI IDIAN VILLAGE, RETURN TO UNNAMED RO TAXI RANK ON THE SAME ROUTE. ALL ROADS THATHAVE BEEN MENTIONEI AND SETTING DOWN OF PASSENGERS UN	d abc	EFT TO P458 LEFT TO	P569 AND RETURN TO RATION, THERE IS
12.2		RIGHT TO NOTE: TO	NDENI TAXI RANK LEFT TO P459, LEFT TO P459 AND RIGHT TO MANDENI TAXI RANK ALL ROADS THAT HAVE BEEN MENTIONE AND SETTING DOWN OF PASSENGERS UN	k. D Abo	OVE ARE LOCAL OPEI	RATION, THERE IS
12.3		TO NEMB RIGHT TO NOTE: TO	NDENI TAXI RANK LEFTTO P459 LEFTTO L E ROAD, RIGHT TO PHUMULA ROAD, RIGH MANDENI TAXI RANK. 'ALL ROADS THAT HAVE BEEN MENTIONE AND SETTING DOWN OF PASSENGERS UN	IT TO D ABC	MALANDELA ROAD IN OVE ARE IOCAL OPER	ITO P459 AND TURN ATION, THERE IS
12.4		LEFT TO N RIGHT TO ROAD 92, MANDENI NOTE: TO	NDENI TAXI RANK LEFT TO P459, LEFT TO NEMBE ROAD, LEFT TO MASAKHANE ROAI INTSHE ROAD, RIGHT TO MABHENGWAN RIGHT TO EKUTHULENI ROAD. LEFT TO M TAXI RANK ALL ROADS THAT HAVEBEEN MENTIONEI AND SETTING DOWN OF PASSENGERS UN	D LEF E ROA IASAK D ABC	T TO ROAD R116, LEF AD, LEFT TO MASAKH, HANE ROAD, LNTO P IVE ARE LOCAL OPER	T TO, GCUMASHE ROAD, ANE ROAD, LEFT TO 459 AND RIGHT TO RATION, THERE IS
12.5		MANDENI	TO REDHILL			
		LEFT TO E	NDENI TAXI RANK LEFT TO P459, RIGHT T BAMBANANI ROAD, LEFT TO INSIMBA ROA NEMBE ROAD, INTO P459, RIGHT TO MANE	D, LEF	T TO IMVUBU ROAD,	
12.6		REKENS/ ALONG AS ALONG G BROWN S POINTS IN	STING AUTHORITY IN THE CURRENT ROU ISITHEBE, SUNDUMBILI TO ISITHEBE INDU S DETAILED IN ROUTE 2 ABOVE THEN AT I REEN STREET THEN DRIVE ALONG ALL TH TREET, ORANGE STREET AND RED STREEN I ISITHEBE INDUSTRIAL AREA DRIVE ALON ING THE SAME FORWARD ROUTE.	ISTRIA SITHE HE MA ET.RE	AL AREA.FROM MAND BE TURN LEFT INTO IN STREETS SUCH AS VERSE ROUTE.FROM	DINI TAXI RANK DRIVE BLUE STREET THEN GO S YELLOW STREET , 1 AGREED UPON PICK-UP
12.7		FROM MA COMPANS	TO BALLITO NDENI TAXI RANK RIGHT TO P459, LEFT T SATION DRIVE AND RIGHT TO BALLITO TAX TAXI RANK.			

		transport Department: Transport Province of KwaZulu-Natal		GAZETTE LGKZNG23-2017-SEP REGION: ALL			
12.8		o hluhluwe.	read 250 left to 22 off rows and turn	right to p.452 and left to blubluur			
		and return on the same route to	road 258 left to n2, off ramp and turn Mandeni taxi rank.	nght to p453 and left to hiuniuwe			
12.9	Mandeni t	o othini.					
			right to unnamed road until reaching k ght and immediate left to Mandeni tax				
12.10	Mandeni t	o vutha.					
	from Mano isithebe cl	deni taxi rank left to p459 left to inic pass nyoni, until reaching y	unnamed road and return on the unnor yutha and return back with the same p	amed road, turn right to p459 pass 459 to Mandeni taxi rank			
12.11	Mandeni t	o Johannesburg.					
	from Mandeni taxi rank right to p459 to p258 right to r102 right to p11 right to r74 onto n3, left to voslors, offload passengers, join beremares onto n3 left to rissik street, right to plein street, proceed to wanderers taxi rank.						
	return route.						
			proceed to m1 south, exit to m2 south ght to p258, left to p459 into Mandeni t				
	alternative)					
			street, right to troye street, left to jepp levillius street, left into wanderers taxi				
12.12	Mandeni t	o tongaat.					
		axi rank right to p459 left to roa eft to gopaal hurbans road, righ	d 258. right to n2 off ramp and turn rig ht to tongaat taxi rank.	ht to r102 m3 becoming Watson			
12.13	Mandeni t	Mandeni to gingindlovu.					
			ni, pass vutha, pass matigulu left to r1 n back to Mandeni taxi rank on the sar				
12.14	Mandeni t	o umsunduzi.					
	from Mano return to u	deni taxi rank to broxwn street r Innamed street to yellow street	ight to yellow stree, right to unnamed right to green street, right to p459 into	road pass msunduzi river and Mandeni taxi rank.			

			transport Department: Transport Province of KwaZulu-Natal		GAZETTE LGKZNG23-2017-SEP REGION: ALL
1)	Ар	plication N	lumber: APP0049568	2)	Gazette Number: LGKZNG23-2017-SEP
3)	Applicant: DLAMINI MW ID NO. 6606065784082 Association: KWANDENGEZI TAXI OWNERS ASSOCIATION		4)	Applicant Address: 599 COFFEE FARM KWANDENGEZI 3607	
5)			nce Holder: NOT APPLICABLE PPLICABLE	6)	Existing Licence Holder Address: NOT APPLICABLE
7)	Ту	pe of appli	cation: ADD AUTHORISATIONS/ROUTES	8)	Operating Licence Number: LGKZN1503001036
9)	Ve	hicle Type	: MINIBUS	10)	1 X 15 (SEATED) + 0 (STANDING)
11)	Re	gion: DUR	BAN WEST		
12.1	1	KWANDER	NGEZI TO CHATSWORTH RK KHAN HOSPI	TAL	
		PICK UP F ROAD, IN	ASSENGERS RIGHT TO M1, PICK UP PAS	SENG	DAD, RIGHT TO OLD RICHMOND ROAD/M61, ERS, OFF-RAMP AND JOIN SHALLCROSS RANK NO 109 OPPOSITE RK KHAN HOSPITAL

			transport Department: Transport Province of KwaZulu-Natal		GAZETTE LGKZNG23-2017-SEP REGION: ALL
1)	Ар	plication N	Number: APP0049864	2)	Gazette Number: LGKZNG23-2017-SEP
3)	ID As	NO . 72081	INANDA-CROSSROADS TAXI	4)	Applicant Address: 123 LINNET ROAD WOODHAVEN PARK MONTCLAIR KWAZULU NATAL 4006
5)			nce Holder: NOT APPLICABLE APPLICABLE	6)	Existing Licence Holder Address: NOT APPLICABLE
7)	Туј	pe of appli	cation: ADD AUTHORISATIONS/ROUTES	8)	Operating Licence Number: LKNKZN0121479
9)	Ve	hicle Type	: NOT AVAILABLE	10)	1 X 15 (SEATED) + 0 (STANDING)
11)		-	ATER NORTH		
12.1		EMTSHEE	BHENI TO KWAMASHU TAXI RANK		
		LEFT TO CURNICK PASSENG LEFT TO I DRIVE SE	108818 PICK UP PASSSENGERS, RÌGHT TC NDLOVU HIGHWAY PICK UP PASSENGER) 1084 S, LEF PICK U T DOV RIVE,	JP PASSENGERS, LEFT TO NTOMBI STREET, WN PASSENGERS, RIGHT TO ABERDARE JOIN MALANDELA ROAD, RIGHT TO
12.2		EMTSHEE	BHENI TO KWA MASHU HOSTEL		
		TO 108818 NDLOVU I LEFT TO 2 PICK UP A MUSA RO	8 PICK UP PASSENGERS, RIGHT TÓ 108460 HIGHWAY PICK UP PASSENGERS, LEFT TC XOLANI MNGADI AVENUE PICK UP PASSEN	6 PICH 0 NTO NGERS ALAN BULA	DMBI BIKO STREET PICK UP PASSENGERS, S, LEFT TO NTOMBI STREET, LEFT TO M25 IDELA ROAD SET DOWN PASSENGERS, JOIN NROAD, JOIN NTOKOZO ROAD INTO
12.3		EMTSHEE	BHENI TO MOUNT EDGECOMBE		
		TO 10881 NDLOVU LEFT TO 2 R102, PAS HILLHEAD	8 PICK UP PASSENGERS, RIGHT TÒ 108460 HIGHWAY PICK UP PASSENGERS, LEFT TC KOLANI MNGADI AVENUE PICK UP PASSEN SS WHITEHOUSE, RIGHT TO SIPHOSETHU D DRIVE SET DOWN PASSENGERS TO GOL N PASSENGERS, BACK TO R102, INTO N10	6 PICK D NTO NGERS ROAD F COU	MBI BIKO STREET PICK UP PASSENGERS, S, LEFT TO NTOMBI STREET, LEFT TO M25, TO
12.4		EMTSHEE	3HENI TO PHOENIX PLAZA		
		TO 108818 NDLOVU LEFT TO 2 PASSENG SET DOW	8 PICK UP PASSENGERS, RIGHT TO 108460 HIGHWAY PICK UP PASSENGERS, LEFT TO XOLANI MNGADI AVENUE PICK UP PASSEN GERS, RIGHT TO PAT MARSHALL STREET, IN PASSENGERS, LEFT TO LENHAM DRIVE	6 PICK D NTO NGERS RIGH1 , LEF1	OMBI BIKO STREET PICK UP PASSENGERS, S, RIGHT TO JUBA BLOSE STREET PICK UP T TO FERN DRIVE, RIGHT TO FARNHAM DRIVE

			transport Department: Transport Province of KwaZulu-Natal				GAZETTE LGKZNG23-2017-SEP REGION: ALL
1)	Ap	plication N	lumber: APP0050749		2)	Gazette Number: LGK	ZNG23-2017-SEP
3)	Ap ID I	plicant: SE NO. 58101 sociation:	MKWANAZI	GELA TAXI	4)	Applicant Address: PO BOX 3644 SUNDUMBILI 4492	
5)			nce Holder: NOT APPLICABLE PPLICABLE		6)	Existing Licence Hold	ler Address:
7)	Тур	pe of appli	cation: ADD AUTHORISATIONS/	ROUTES	8)	Operating Licence Nu LGKZN0903000129	imber:
	Re	hicle Type gion: ILEM	BE		10)	1 X 15 (SEATED) + 0 (
12.1		ROAD, TU RETURN E NOTE: TO	NDENI TAXI RANK LEFT TO P 45 RN RIGHT TO P459 PASS ISITH BACK WITH P459 TO MANDENI 1 ALL ROADS THAT HAVE BEEN AND SETTING DOWN OF PASSE	EBE CLINIC TAXI RANK. MENTIONE	D ABC	S NYONI UNTIL REACH OVE ARE LOCAL OPER	HING VUTHA AND ATION, THERE IS
12.2		REACH IN MANDENI NOTE: TO	NDENI TAXI RANK RIGHT TO P4 DIAN VILLAGE, RETURN TO UN TAXI RANK ON THE SAME ROU ALL ROADS THATHAVE BEEN N AND SETTING DOWN OF PASSE	INAMED RO JTE. MENTIONEI	AD LE	EFT TO P458 LEFT TO F	P569 AND RETURN TO ATION, THERE IS
12.3		RIGHT TO STREET F NOTE: TO	NDENI TAXI RANK LEFT TO P45 UNNAMED ROAD PASS UMSUN RIGHTTO GREEN STREET, RIGH ALL ROADS THAT HAVE BEEN AND SETTING DOWN OF PASSE	NDUZI RIVE IT TO P459 MENTIONE	r ani Into D abo	D RETURN TO UNNAMI MANDENI TAXI RANK. DVE ARE LOCAL OPER	ED STREET, TO YELLOW ATION, THERE IS
12.4		KHENANA IMMEDIAT NOTE: TO	NDENI TAXI RANK TURNS LEFT , AND RETURN ON THE UNNAM E LEFT TO MANDENI TAXI RAN ALL ROADS THAT HAVE BEEN AND SETTING DOWN OF PASSE	IED ROAD, K. MENTIONE	LEFT D ABC	TO P459 AND THEN TU OVE ARE LOCAL OPER	JRN RIGHT AND ATION, THERE IS
12.5		LEFT TO E LEFT TO S PHUMULA NOTE: TO	NDENI TAXI RANK LEFT TO P45 BAMBANANI STREET, RIGHT TO BIYAKHULA ROAD RIGHT TO RC ROAD AND RETURN ON THE S ALL ROADS THAT HAVE BEEN AND SETTING DOWN OF PASSE) SALVESH DAD 67, RIG SAME ROUT MENTIONE	ROAD HT TO E TO D ABC), IEFT TO UMVEMVE, F O NDUMO ROAD, LEFT MANDENI TAXI RANK. OVE ARE LOCAL OPER	RIGHT TO IMBILA ROAD , TO ROAD 61, LEFT TO ATION, THERE IS
12.6		RIGHT TO NOTE: TO	NDENI TAXI RANK LEFT TO P45 P459 AND RIGHT TO MANDENI ALL ROADS THAT HAVE BEEN AND SETTING DOWN OF PASSE	TAXI RANK MENTIONE	k. D abc	OVE ARE LOCAL OPER	ATION, THERE IS
12.7		TO NEMBI RIGHT TO NOTE: TO	NDENI TAXI RANK LEFTTO P459 E ROAD, RIGHT TO PHUMULA R MANDENI TAXI RANK. YALL ROADS THAT HAVE BEEN AND SETTING DOWN OF PASSE	ROAD, RIGH MENTIONE	IT TO I D ABC	MALANDELA ROAD IN	TO P459 AND TURN ATION, THERE IS



transport
Department:



Transport
Province of KwaZulu-Natal

REGION: ALL

12.8	FROM MANDENI TAXI RANK LEFT TO P459, LEFT TO NKONJANE ROAD, RIGHT TO MAFUNDA ROAD, LEFT TO NEMBE ROAD, LEFT TO MASAKHANE ROAD LEFT TO ROAD R116, LEFT TO, GCUMASHE ROAD, RIGHT TO INTSHE ROAD, RIGHT TO MABHENGWANE ROAD, LEFT TO MASAKHANE ROAD, LEFT TO ROAD 92, RIGHT TO EKUTHULENI ROAD. LEFT TO MASAKHANE ROAD, LNTO P459 AND RIGHT TO MANDENI TAXI RANK NOTE: TO ALL ROADS THAT HAVEBEEN MENTIONED ABOVE ARE LOCAL OPERATION, THERE IS PICKING AND SETTING DOWN OF PASSENGERS UNTIL REACHING MANDENITAXI RANK.	
12.9	MANDENI TO REDHILL	
	FROM MANDENI TAXI RANK LEFT TO P459, RIGHT TO NKONJANE ROAD, RIGHT TO MAFUNDA ROAD, LEFT TO BAMBANANI ROAD, LEFT TO INSIMBA ROAD, LEFT TO IMVUBU ROAD, RIGHT TO ROAD 55, LEFT TO NEMBE ROAD, INTO P459, RIGHT TO MANDENI TAXI RANK.	

		transport Department: Transport Province of KwaZulu-Natal		GAZETTE LGKZNG23-2017-SEP REGION: ALL
1)	Application	Number: APP0081062	2)	Gazette Number: LGKZNG23-2017-SEP
3)	Applicant: S ID NO. 63053 Association:		4)	Applicant Address: PO BOX 2233 INGWAVUMA KWAZULU NATAL
				3968
5)		ence Holder: NOT APPLICABLE APPLICABLE	6)	Existing Licence Holder Address: NOT APPLICABLE
7)	Type of appl	ication: ADD AUTHORISATIONS/ROUTES	8)	Operating Licence Number: LGKZN0603000089
9)	Vehicle Type	e: MINIBUS	10)	1 X 15 (SEATED) + 0 (STANDING)
11)	Region: UM	KHANYAKUDE		
12.1	N2 PASS		N LEFT	ASS JOZINI, PASS NKONKONI TURN LEFT TO T TO R102 TURN RIGHT TO EMPANGENI TAXI E SAME ROUTE WITH PASSENGERS.
12.2	PONGOL BETHAL I WAY SHO	A PASS PIET RETIEF, THEN TURN RIGHT I N17, PASS KING ROSE, TURN LEFT INTO I OP OF PORTSHEPSTOOM ROAD AND RAN FT TO GREATER WESTERN AREA RETURI	NTO N N17 JO DFON1	HANNESBURG TURN LEFT INTO N17 FOUR EIN TURN RIGHT INTO RANDFONTEIN ROAD
12.3	HLUHLUV	NE, PASS MTUBATUBA PASS EMPANGENI RAIGHT INTO YMCA TAXI RANK AND RETU	, PASS	SS JOZINI, PASS NKONKONI TURN TO N2 PASS TONGAAT, PASS BALLITO, THEN LEFT TO CK USING THE SAME ROUTE WITH

		transport Department:		GAZETTE
4		Transport Province of KwaZulu-Natal		REGION: ALL
1)	Application	Number: APP0081262	2)	Gazette Number: LGKZNG23-2017-SEP
3)	Applicant: M ID NO. 75020 Association:		4)	Applicant Address: E82 NTUZUMA T/SHIP PO KWA MASHU DURBAN, KWA ZULU NATAL 4360
5)	Existing Lice ID NO. NOT	ence Holder: NOT APPLICABLE APPLICABLE	6)	Existing Licence Holder Address: NOT APPLICABLE
7)	Type of appl	ication: ADD AUTHORISATIONS/ROUTES	8)	Operating Licence Number: LGKZN1403000363
9)	Vehicle Type	: MINIBUS	10)	1 X 9 (SEATED) + 0 (STANDING)
11)		ATER NORTH		
12.1	1. NTUZU	MA TO DURBAN		
	LEFT TO MTHELEF (PICK AN DROP), L POLICE S XAMU (PI AND DRC LEFT TO WITH BUI ITHENDE WHEN RE TAXI RAN (PICK ANL PICK ANL IMMEDIA (NHLUNW	LBHUCE DRIVE PICK AND DROP, RIGHT TO KISI (PICK AND DROP), RIGHT TO MADAMF/ D DROP), LEFT TO INGCEBO DRIVE (PICK // EFT TO INGCEBO DRIVE (PICK UP PASSEN STATION LEFT TO UNNAMED ROAD RIGHT CK UP), LEFT TO LHOBHE PICK AND DROF P) AND TURN BACK TO ENGEN GARAGE V IVONDWE (PICK AND DROP), RIGHT TO BU HLE BODWA WALK (PICK AND DROP) LEFT LE DRIVE (PICKAND DROP) LEFT TO BHEK EACHING SANDLWANA DRIVE, LEFT TO ITH IK, LEFT TO KING DINUZULU DRIVE (PICK // D DROP), RETURN TO KING DINUZULU DRIVE CK AND DROP) RIGHT TO SIQUBUQUBU RO D DROP), RIGHT TO NKATHAZO ROAD (NEV TE LEFT TO ITHENDELE DRIVE (PICK UP AI /ANE) PICK AND DROP.	o Ing ana (f and d igers to lb pas vith i hle e to iv uzul iende and d ve (p oad (PICK AND DROP), RIGHT TO LBHUCE DRIVE DROP), RIGHT TO NDIYAZANA (PICK AND S), RIGHT TO INTSISHO PASS NTUZUMA BHUCE (PICK UP PASSENGERS) RIGHT TO SSENGERS), LEFT TO ITHENDELE DRIVE (PICK THENDELE DRIVE (PICK UP PASSENGERS) BODWA WALK (PICK AND DROP), RETURN /ONDWE (PICK AND DROP) LEFT TO U DRIVE (PICK AND DROP), RETURN AND ELE DRIVE (PICK AND DROP) PASS NTUZUMA DROP), AND TURN BACK TO SINAMUVA DRIVE PICK AND DROP), LEFT TO XOLANI NGCOBO PICK AND DROP), RIGHT TO UNNAMED ROAD (AD- PICK AND DROP) TURN RIGHT THEN
	FROM NT (M21), IN ⁻ TAXI RAN		ST RO	TO M25, RIGHT TO N2, LEFT TO INANDA ROAD OAD AND PROCEED TO CENTENARY ROAD DUTE.
	LEFT TO			2, LEFT TO INANDA ROAD (M21) OFF RAMP AND TENARY ROAD TAXI RANK AND RETURN TO
	ALTERNA	TIVE THREE		
	INTO ALIO			O N2, LEFT TO N3 INTO OLD DUTCH ROAD, DCCED TO SOLDIERS WAY TAXI RANK AND
	ALTERNA	TIVE FOUR		
	ROAD, TO TERRACE	D UMNGENI LEFT TO ARGYLE ROAD, RIGH	t to e Drdin	25, RIGHT TO N2, RIGHT TO NORTH COAST BRICKFIELD, INTO POINT ROAD, RIGHT TO BAY IANCE ROAD, LEFT TO SOLDIERS WAY, RIGHT CEED TO SOLDI

ALSO ALLE SALE

Province of KwaZulu-Natal

GAZETTE LGKZNG23-2017-SEP REGION: ALL

12.2 2. NTUZUMA TO CROSSROAD

Transport

FROM NTUZUMA TAXI RANK TO LHOBHE ROAD LEFT TO MBALANE ROAD (PICK UP PASSENGERS), LEFT TO IBHUCE DRIVE PICK AND DROP, RIGHT TO INGCEBO DRIVE PICK AND DROP, RIGHT TO MTHELEKISI (PICK AND DROP), RIGHT TO MADAMFANA (PICK AND DROP), RIGHT TO IBHUCE DRIVE (PICK AND DROP), LEFT TO INGCEBO DRIVE (PICK AND DROP), RIGHT TO NDIYAZANA (PICK AND DROP), LEFT TO INGCEBO DRIVE (PICK UP PASSENGERS), RIGHT TO INTSISHO PASS NTUZUMA POLICE STATION LEFT TO UNNAMED ROAD RIGHT TO IBHUCE (PICK UP PASSENGERS) RIGHT TO XAMU (PICK UP), LEFT TO LHOBHE PICK AND DROP PASSENGERS), LEFT TO ITHENDELE DRIVE(PICK AND DROP) AND TURN BACK TO ENGEN GARAGE WITH ITHENDELE DRIVE (PICK UP PASSENGERS) LEFT TO IVONDWE (PICK AND DROP), RIGHT TO BUHLE BODWA WALK (PICK AND DROP), RETURN WITH BUHLE BODWA WALK (PICK AND DROP) LEFT TO IVONDWE (PICK AND DROP), RETURN AND WHEN REACHING SANDLWANA DRIVE, LEFT TO ITHENDELE DRIVE (PICK AND DROP), RETURN AND WHEN REACHING SANDLWANA DRIVE, LEFT TO ITHENDELE DRIVE (PICK AND DROP) PASS NTUZUMA TAXI RANK, LEFT TO KING DINUZULU DRIVE (PICK AND DROP), LEFT TO XOLANI NGCOBO WALK (PICK AND DROP) RIGHT TO SIQUBUQUBU ROAD (PICK AND DROP), LEFT TO XOLANI NGCOBO WALK (PICK AND DROP) RIGHT TO SIQUBUQUBU ROAD (PICK AND DROP), TO NNAMED ROAD (PICK AND DROP), RIGHT TO SIQUBUQUBU ROAD (PICK AND DROP), TURN RIGHT THEN IMMEDIATE LEFT TO ITHENDELE DRIVE (PICK UP AND DROP), THEN LEFT TO NTUZUMA (NHLUNGWANE) PICK AND DROP, RIGHT TO MXATHAZO ROAD (NEW ROAD- PICK AND DROP), TURN RIGHT THEN IMMEDIATE LEFT TO ITHENDELE DRIVE (PICK UP AND DROP), THEN LEFT TO NTUZUMA (NHLUNGWANE) PICK AND DROP, RIGHT TO M25 OFF RAMP ON CURNICK NDLOVU WAY, DROP OFF PASSENGERS RIGHT TO MALANDELA ROAD INTO CROSSROAD TAXI RANK AND RETURN ON THE SAME ROUTE.	Ε
FROM NTUZUMA TAXI RANK TO IHOBHE ROAD LEFT TO MBALANE ROAD (PICK UP PASSENGERS), LEFT TO IBHUCE DRIVE PICK AND DROP, RIGHT TO INGCEBO DRIVE PICK AND DROP, RIGHT TO MTHELEKISI (PICK AND DROP), RIGHT TO MADAMFANA (PICK AND DROP), RIGHT TO IBHUCE DRIVE (PICK AND DROP), LEFT TO INGCEBO DRIVE (PICK AND DROP), RIGHT TO NDIYAZANA (PICK AND DROP), LEFT TO INGCEBO DRIVE (PICK UP PASSENGERS), RIGHT TO INTSISHO PASS NTUZUMA POLICE STATION LEFT TO UNNAMED ROAD RIGHT TO IBHUCE (PICK UP PASSENGERS) RIGHT TO XAMU (PICK UP), LEFT TO IHOBHE PICK AND DROP PASSENGERS), LEFT TO ITHENDELE DRIVE (PICK AND DROP) AND TURN BACK TO ENGEN GARAGE WITH ITHENDELE DRIVE (PICK UP PASSENGERS) LEFT TO IVONDWE (PICK AND DROP), RIGHT TO BUHLE BODWA WALK (PICK AND DROP), RETURN WITH BUHLE BODWA WALK (PICK AND DROP) LEFT TO IVONDWE (PICK AND DROP) LEFT TO ITHENDELE DRIVE (PICK AND DROP) LEFT TO BHEKUZULU DRIVE (PICK AND DROP), RETURN AND WHEN REACHING SANDLWANA DRIVE, LEFT TO ITHENDELE DRIVE (PICK AND DROP), RETURN AND KHEN REACHING SANDLWANA DRIVE, DRIVE (PICK AND DROP), AND TURN TO SINAMUVA DRIVE (PICK AND DROP), RETURN TO KING DINUZULU DRIVE (PICK AND DROP), LEFT TO XOLANI NGCOBO WALK (PICK AND DROP) RIGHT TO SIQUBUQUBU ROAD (PICK AND DROP), RIGHT TO UNNAMED ROAD (PICK AND DROP), RIGHT TO	1
NKATHAZO ROAD (NEW ROAD- PICK AND DROP), TURN RIGHT THEN IMMEDIATE LEFT TO ITHENDELE DRIVE (PICK UP AND DROP), THEN LEFT TO NTUZUMA ACCESS (NHLUNGWANE) PICK AND DROP, RIGHT TO M25 ,TO HUNSLET ROAD AND RIGHT TO ABERDINE ROAD , PICK AND DROP AND RETURN TO NTUZUMA ON THE SAME ROUTE.)

GAZETTE

REGION: ALL

LGKZNG23-2017-SEP



transportDepartment:

Transport Province of KwaZulu-Natal

12.4 4. NTUZUMA TO KWAMASHU

(PICK AND DROP), RIGHT TO MADAMFANA (PICK AND DROP), RIGHT TO IBHUCE DRIVE (PICK AND DROP), LEFT TO INGCEBO DRIVE (PICK AND DROP), RIGHT TO NDIYAZANA (PICK AND DROP), LEFT INGCEBO DRIVE (PICK UP PASSENGERS), RIGHT TO INTSISHO PASS NTUZUMA POLICE STATION I TO UNNAMED ROAD RIGHT TO IBHUCE (PICK UP PASSENGERS) RIGHT TO XAMU (PICK UP), LEFT IHOBHE PICK AND DROP PASSENGERS, LEFT TO ITHENDELE DRIVE (PICK AND DROP) AND TURN TO ENGEN GARAGE WITH ITHENDELE DRIVE (PICK UP PASSENGERS) LEFT TO IVONDWE (PICK AND DROP), RIGHT TO BUHLE BODWA WALK (PICK AND DROP), RETURN WITH BUHLE BODWA WALK (PICK AND DROP), RETURN WITH BUHLE BODWA WALK (PICK AND DROP), LEFT TO ITHENDELE DRIVE (PICK AND DROP) LEFT TO IVONDWE (PICK AND DROP), RETURN AND WHEN REACHING SANDLWANA DRIVE, LE TO BHEKUZULU DRIVE (PICK AND DROP), RETURN AND WHEN REACHING SANDLWANA DRIVE, LE TO ITHENDELE DRIVE (PICK AND DROP), RETURN AND WHEN REACHING SANDLWANA DRIVE, LE TO ITHENDELE DRIVE (PICK AND DROP), RETURN AND WHEN REACHING SANDLWANA DRIVE, LE TO ITHENDELE DRIVE (PICK AND DROP), RETURN AND WHEN REACHING SANDLWANA DRIVE, LE TO ITHENDELE DRIVE (PICK AND DROP), LEFT TO XOLANI NGCOBO WALK (PICK AND DROP) RIGHT TO SIQUBUQUBU ROAD (PICK AND DROP), RIGHT TO UNNAMED ROAD (PICK AND DROP), RIGHT TO NKATHAZO ROAD (NEW ROAD-PICK AND DROP), TURN RIGHT THEN IMMEDIATE LEFT TO ITHENDE DRIVE (PICK UP AND DROP), THEN LEFT TO NTUZUMA ACCESS (NHLUNGWANE) PICK AND DROP, I ITHENDELE DRIVE , JOIN LINDA ROAD (NO PICKING UP AND DROPPING OF PASSENGERS) RIGHT TO BHEJANE ROAD (NO PICKING AND DROPPING) LEFT TO LINDA NZAMA ROAD , INTO KWAMASHU T/ RANK AND RETURN TO NTUZUMA ON THE SAME ROUTE.	EFT TO BACK D CK T T VE LE JTO O
 12.5 5. NTUZUMA TO UMHLANGA ROCKS FROM NTUZUMA TAXI RANK TO IHOBHE ROAD LEFT TO MBALANE ROAD (PICK UP PASSENGERS), TO IBHUCE DRIVE PICK AND DROP, RIGHT TO INGCEBO DRIVE PICK AND DROP, RIGHT TO MTHEL (PICK AND DROP), RIGHT TO MADAMFANA (PICK AND DROP), RIGHT TO IBHUCE DRIVE (PICK AND DROP), LEFT TO INGCEBO DRIVE (PICK AND DROP), RIGHT TO NDIYAZANA (PICK AND DROP), LEFT INGCEBO DRIVE (PICK UP PASSENGERS), RIGHT TO INTSISHO PASS NTUZUMA POLICE STATION I TO UNNAMED ROAD RIGHT TO IBHUCE (PICK UP PASSENGERS) RIGHT TO XAMU (PICK UP), LEFT IHOBHE PICK AND DROP PASSENGERS), LEFT TO ITHENDELE DRIVE (PICK AND DROP) AND TURN ENGEN GARAGE WITH ITHENDELE DRIVE (PICK UP PASSENGERS) LEFT TO IVONDWE (PICK AND DROP), RIGHT TO BUHLE BODWA WALK (PICK UP PASSENGERS) LEFT TO IVONDWE (PICK AND DROP), RIGHT TO BUHLE BODWA WALK (PICK AND DROP), RETURN WITH BUHLE BODWA WALK (P AND DROP) LEFT TO IVONDWE (PICK AND DROP), LEFT TO ITHENDELE DRIVE (PICK AND DROP) LI TO BHEKUZULU DRIVE (PICK AND DROP), RETURN AND WHEN REACHING SANDLWANA DRIVE, LE TO ITHENDELE DRIVE (PICK AND DROP), RETURN AND WHEN REACHING SANDLWANA DRIVE, LE TO ITHENDELE DRIVE (PICK AND DROP), LEFT TO XUMA TAXI RANK, LEFT TO KING DINUZULU DR (PICK AND DROP), AND TURN BACK TO SINAMUVA DRIVE (PICK AND DROP), RETURN TO KING DINUZULU DRIVE (PICK AND DROP), LEFT TO XOLANI NGCOBO WALK (PICK AND DROP), RIGHT TO SIQUBUQUBU ROAD (PICK AND DROP), LEFT TO NUNAMED ROAD (PICK AND DROP), RIGHT TO NKATHAZO ROAD (NEW ROAD- PICK AND DROP), TURN RIGHT THEN IMMEDIATE LEFT TO ITHEND DRIVE (PICK UP AND DROP). THEN LEFT TO MILANGA ROCKS (NHLUNGWANE) PICK AND DROP, RIGHT TO M25, LEFT TO N2, LEFT TO M41, RIGHT WITH M41 AND OFF RAMP TO M12, LEFT WITH N INTO TRAFFIC CIRCLE ,RIGHT TO UMHLANGA ROCKS DRIVE LEFT TO TANAGER WAY INTO UMHLA TAXI RANK AND RETURN TO NTUZUMA ON THE SAME ROUTE. RETURN 2 FROM UMHLANGA TAXI RANK RIGHT TO CHATWEL , RIGHT TO UMHLANGA ROCKS DRIVE , BECON LIGHTHOUSE STREET , LEFT TO M12 , RIGHT TO M41, INTO N2 , OFF RAMP, RIGHT TO	EKISI TO EFT TO TO CK FT ZLE 12, NGA



transport Department:

Province of KwaZulu-Natal

Transport

GAZETTE LGKZNG23-2017-SEP REGION: ALL

12.6	5. NTUZUMA TO VERULAM
	FROM NTUZUMA TAXI RANK TO IHOBHE ROAD LEFT TO MBALANE ROAD (PICK UP PASSENGERS), LEFT TO IBHUCE DRIVE PICK AND DROP, RIGHT TO INGCEBO DRIVE PICK AND DROP, RIGHT TO MTHELEKISI (PICK AND DROP), RIGHT TO MADAMFANA (PICK AND DROP), RIGHT TO IBHUCE DRIVE (PICK AND DROP), LEFT TO INGCEBO DRIVE (PICK ANDDROP), RIGHT TO NDIYAZANA (PICK AND DROP), LEFT TO INGCEBO DRIVE (PICK UP PASSENGERS), RIGHT TO INTSISHO PASS NTUZUMA POLICE STATION LEFT TO UNNAMED ROAD RIGHT TO IBHUCE (PICK UP PASSENGERS) RIGHT TO XAMU (PICK UP), LEFT TO IHOBHE PICK AND DROP PASSENGERS), LEFT TO ITHENDELE DRIVE (PICK AND DROP) AND TURN BACK TO ENGEN GARAGE WITH ITHENDELE DRIVE (PICK UP PASSENGERS) LEFT TO IVONDWE (PICK AND DROP), RIGHT TO BUHLE BODWA WALK (PICK AND DROP), RETURN WITH BUHLE BODWA WALK (PICK AND DROP) LEFT TO IVONDWE (PICK AND DROP) LEFT TO ITHENDELE DRIVE (PICK AND DROP) LEFT TO BHEKUZULU DRIVE (PICK AND DROP), RETURN AND WHEN REACHING SANDLWANA DRIVE, LEFT TO ITHENDELE DRIVE (PICK AND DROP), RETURN AND WHEN REACHING SANDLWANA DRIVE, LEFT TO ITHENDELE DRIVE (PICK AND DROP) PASS NTUZURNATAXI RANK, LEFT TO KING DINUZULU DRIVE (PICK AND DROP), AND TURN TO SINAMUVA DRIVE (PICK AND DROP), RETURN TO KING DINUZULU DRIVE (PICK AND DROP), RIGHT TO UNNAMED ROAD (PICK AND DROP), RIGHT TO SIQUBUQUBU ROAD (PICK AND DROP), RIGHT TO UNNAMED ROAD (PICK AND DROP), RIGHT TO NKATHAZO ROAD (NEW ROAD-PICK ANDDROP), TURN RIGHT THEN IMMEDIATE LEFT TO ITHENDELE DRIVE (PICK UP AND DROP), THEN LEFT TO NTUZUMA ACCESS (NHLUNGWANE) PICK AND DROP, RIGHT TO M25 OFF RAMP AND TURN TO R102 (MT. EDGE COME) PASS OTTAWA (DROP OFF ONLY) , LEFT TO M27 INTO IRELAND STREET TO IRELAND STREET TAXI RANK AND RETURN ON THE SAME ROUTE.
12.7	7. NTUZUMA TO PINETOWN
	FROM NTUZUMA TAXI RANK TO IHOBHE ROAD LEFT TO MBALANE ROAD (PICK UP PASSENGERS), LEFT TO IBHUCE DRIVE PICK AND DROP, RIGHT TO MADAMFANA (PICK AND DROP), RIGHT TO IBHUCE DRIVE (PICK AND DROP), RIGHT TO IBHUCE DRIVE (PICK AND DROP), RIGHT TO IBHUCE DRIVE (PICK AND DROP), LEFT TO INGCEBO DRIVE (PICK AND DROP), RIGHT TO IDYAZANA (PICK AND DROP), LEFT TO INGCEBO DRIVE (PICK UP PASSENGERS), RIGHT TO INTSISHO PASS NTUZUMA POLICE STATION LEFT TO UNNAMED ROAD RIGHT TO IBHUCE (PICK UP PASSENGERS), RIGHT TO XAMU (PICK UP), LEFT TO IHOBHE (PICK AND DROP PASSENGERS), LEFT TO ITHENDELE DRIVE (PICK AND DROP) AND TURN TO ENGEN GARAGE WITH ITHENDELE DRIVE (PICK UP PASSENGERS)) LEFT TO ITHENDELE DRIVE (PICK AND DROP) AND TURN TO ENGEN GARAGE WITH ITHENDELE DRIVE (PICK AND DROP), RETURN WITH BUHLE BODWA WALK (PICK AND DROP), RIGHT TO BUHLE BODWA WALK (PICK AND DROP), RETURN WITH BUHLE BODWA WALK (PICK AND DROP), RIGHT TO INONDWE (PICK AND DROP) LEFT TO ITHENDELE DRIVE (PICK AND DROP) LEFT TO THENDELE DRIVE (PICK AND DROP), LEFT TO NTUZUMA TAXI RANK, LEFT TO KING DINUZULU DRIVE (PICK AND DROP), RETURN AND WHEN REACHING SANDLWANA DRIVE, LEFT TO TO INNAMED ROAD (PICK AND DROP), RIGHT TO SINAMUVA DRIVE (PICK AND DROP), RETURN TO KING DINUZULU DRIVE (PICK AND DROP), LEFT TO NUXUMA ACCESS (NHLUNGWANE) PICK AND DROP, RIGHT TO NAS, RIGHT TO N2, OFF RAMP TO M19, INTO ST. JOHNS AVENUE RIGHT TO JOSIAH GUMEDE STREET, LEFT TO MOODIE STREET, RIGHT TO HILL STREET TAXI RANK , LEFT TO NTUZUMA ACCESS, PICK AND DROP PASS NKATHAZO ROAD, PICK AND DROP, RIGHT TO ITHENDELE DRIVE (PICK AND ACCESS, PICK AND DROP, RIGHT TO NTUZUMA ACCESS, PICK AND DROP, RIGHT TO ITHENDELE DRIVE (PICK AND DROP PASS NKATHAZ

1)	Application	transport Department: Transport Province of KwaZulu-Natal Number: APP0081264	2)	GAZETTE LGKZNG23-2017-SEP REGION: ALL Gazette Number: LGKZNG23-2017-SEP
3)	Applicant: V ID NO. 6401 ⁻ Association		4)	Applicant Address: 133 AVOCA HILLS DRIVE AVOCA HILLS, DURBAN KWA ZULU NATAL 4001
5)		ence Holder: NOT APPLICABLE APPLICABLE	6)	Existing Licence Holder Address: NOT APPLICABLE
7)	Type of app	lication: ADD AUTHORISATIONS/ROUTES	8)	Operating Licence Number: LGKZN1403000481
9)	Vehicle Type		10)	1 X 15 (SEATED) + 0 (STANDING)
11) 12.1		EATER NORTH IMA TO DURBAN		
	LEFT TO MTHELEI (PICK AN DROP), L POLICE S XAMU (P AND DRC LEFT TO WITH BU ITHENDE WHEN RI TAXI RAN (PICK ANI WALK (P) PICK ANI IMMEDIA (NHLUNV	D DROP), LEFT TO INGCEBO DRIVE (PICK / EFT TO INGCEBO DRIVE (PICK UP PASSEN STATION LEFT TO UNNAMED ROAD RIGHT ICK UP), LEFT TO LHOBHE PICK AND DROP DP) AND TURN BACK TO ENGEN GARAGE V IVONDWE (PICK AND DROP), RIGHT TO BU HLE BODWA WALK (PICK AND DROP) LEFT CLE DRIVE (PICKAND DROP) LEFT TO BHEK EACHING SANDLWANA DRIVE, LEFT TO ITH NK, LEFT TO KING DINUZULU DRIVE (PICK / D DROP), RETURN TO KING DINUZULU DRIVE (CK AND DROP) RIGHT TO SIQUBUQUBU R D DROP), RIGHT TO NKATHAZO ROAD (NEV TE LEFT TO ITHENDELE DRIVE (PICK UP AL VANE) PICK AND DROP.	o Ing ana (I and d igers to lb p pas vith i hle e to iv uzul iende and d ve (P oad (CEBO DRIVE PICK AND DROP, RIGHT TO PICK AND DROP), RIGHT TO LBHUCE DRIVE PROP), RIGHT TO NDIYAZANA (PICK AND S), RIGHT TO INTSISHO PASS NTUZUMA HUCE (PICK UP PASSENGERS) RIGHT TO SENGERS), LEFT TO ITHENDELE DRIVE (PICK THENDELE DRIVE (PICK UP PASSENGERS) 30DWA WALK (PICK AND DROP), RETURN ONDWE (PICK AND DROP), RETURN ONDWE (PICK AND DROP), RETURN AND ELE DRIVE (PICK AND DROP) PASS NTUZUMA ROP), AND TURN BACK TO SINAMUVA DRIVE ICK AND DROP), LEFT TO XOLANI NGCOBO PICK AND DROP), RIGHT TO UNNAMED ROAD (D- PICK AND DROP) TURN RIGHT THEN
	FROM NT (M21), IN TAXI RAN ALTERNA FROM NT LEFT TO	TO SEA COW LAKÈ, RIGHT TO NORTH COA NK AND RETURN TO NTUZUMA ON THE SAI ATIVE TWO FUZUMA ACCESS, TURN RIGHT TO M25, IN	ST ROME RO	TO M25, RIGHT TO N2, LEFT TO INANDA ROAD DAD AND PROCEED TO CENTENARY ROAD DUTE. , LEFT TO INANDA ROAD (M21) OFF RAMP AND ENARY ROAD TAXI RANK AND RETURN TO
	ALTERNA	ATIVE THREE		
	INTO ALI			D N2, LEFT TO N3 INTO OLD DUTCH ROAD, DCCED TO SOLDIERS WAY TAXI RANK AND
	ALTERNA	ATIVE FOUR		
	ROAD, TO		t to e Drdin	BRICKFIELD, INTO POINT ROAD, RIGHT TO BAY ANCE ROAD, LEFT TO SOLDIERS WAY, RIGHT

ALL

Province of KwaZulu-Natal

GAZETTE LGKZNG23-2017-SEP REGION: ALL

12.2 2. NTUZUMA TO CROSSROAD

Transport

FROM NTUZUMA TAXI RANK TO LHOBHE ROAD LEFT TO MBALANE ROAD (PICK UP PASSENGERS), LEFT TO IBHUCE DRIVE PICK AND DROP, RIGHT TO INGCEBO DRIVE PICK AND DROP, RIGHT TO MTHELEKISI (PICK AND DROP), RIGHT TO MADAMFANA (PICK AND DROP), RIGHT TO IBHUCE DRIVE (PICK AND DROP), LEFT TO INGCEBO DRIVE (PICK AND DROP), RIGHT TO NDIYAZANA (PICK AND DROP), LEFT TO INGCEBO DRIVE (PICK UP PASSENGERS), RIGHT TO INTSISHO PASS NTUZUMA POLICE STATION LEFT TO UNNAMED ROAD RIGHT TO IBHUCE (PICK UP PASSENGERS) RIGHT TO XAMU (PICK UP), LEFT TO LHOBHE PICK AND DROP PASSENGERS), LEFT TO ITHENDELE DRIVE(PICK AND DROP) AND TURN BACK TO ENGEN GARAGE WITH ITHENDELE DRIVE (PICK UP PASSENGERS) LEFT TO IVONDWE (PICK AND DROP), RIGHT TO BUHLE BODWA WALK (PICK AND DROP), RETURN WITH BUHLE BODWA WALK (PICK AND DROP), LEFT TO IVONDWE (PICK AND DROP), RETURN AND WHEN REACHING SANDLWANA DRIVE, LEFT TO BHEKUZULU DRIVE (PICK AND DROP), RETURN AND WHEN REACHING SANDLWANA DRIVE, LEFT TO ITHENDELE DRIVE (PICK AND DROP) PASS NTUZUMA TAXI RANK, LEFT TO KING DINUZULU DRIVE (PICK AND DROP), AND TURN TO SINAMUVA DRIVE (PICK AND DROP), RIGHT TO SIQUBUQUBU ROAD (PICK AND DROP), LEFT TO VONAMED ROAD (PICK AND DROP), RIGHT TO SIQUBUQUBU ROAD (PICK AND DROP), TURN RIGHT THEN IMMEDIATI LEFT TO ITHENDELE DRIVE (PICK UP AND DROP), THEN LEFT TO NTUZUMA (NHLUNGWANE) PICK AND DROP, RIGHT TO NKATHAZO ROAD (NEW ROAD-PICK AND DROP), TURN RIGHT THEN IMMEDIATI LEFT TO ITHENDELE DRIVE (PICK UP AND DROP), THEN LEFT TO NTUZUMA (NHLUNGWANE) PICK AND DROP, RIGHT TO M25 OFF RAMP ON CURNICK NDLOVU WAY, DROP OFF PASSENGERS RIGHT TO MALANDELA ROAD INTO CROSSROAD TAXI RANK AND RETURN ON THE SAME ROUTE.	< E
FROM NTUZUMA TAXI RANK TO IHOBHE ROAD LEFT TO MBALANE ROAD (PICK UP PASSENGERS), LEF TO IBHUCE DRIVE PICK AND DROP, RIGHT TO INGCEBO DRIVE PICK AND DROP, RIGHT TO MTHELEKIS (PICK AND DROP), RIGHT TO MADAMFANA (PICK AND DROP), RIGHT TO IBHUCE DRIVE (PICK AND DROP), LEFT TO INGCEBO DRIVE (PICK AND DROP), RIGHT TO NDIYAZANA (PICK AND DROP), LEFT TO INGCEBO DRIVE (PICK UP PASSENGERS), RIGHT TO INTSISHO PASS NTUZUMA POLICE STATION LEFT TO UNNAMED ROAD RIGHT TO IBHUCE (PICK UP PASSENGERS) RIGHT TO XAMU (PICK UP), LEFT TO IHOBHE PICK AND DROP PASSENGERS), LEFT TO ITHENDELE DRIVE (PICK AND DROP) AND TURN BACK TO ENGEN GARAGE WITH ITHENDELE DRIVE (PICK UP PASSENGERS) LEFT TO IVONDWE (PICK AND DROP), RIGHT TO BUHLE BODWA WALK (PICK AND DROP), RETURN WITH BUHLE BODWA WALK (PICK AND DROP) LEFT TO IVONDWE (PICK AND DROP) LEFT TO ITHENDELE DRIVE (PICK AND DROP) LEFT TO BHEKUZULU DRIVE (PICK AND DROP), RETURN AND WHEN REACHING SANDLWANA DRIVE, LEFT TO ITHENDELE DRIVE (PICK AND DROP) PASS NTUZUMA TAXI RANK, LEFT TO KING DINUZULU DRIVE (PICK AND DROP), AND TURN TO SINAMUVA DRIVE (PICK AND DROP), RETURN TO KING	SI)
DINUZULU DRIVE (PICK AND DROP), LEFT TO XOLANI NGCOBO WALK (PICK AND DROP) RIGHT TO SIQUBUQUBU ROAD (PICK AND DROP), RIGHT TO UNNAMED ROAD (PICK AND DROP), RIGHT TO NKATHAZO ROAD (NEW ROAD- PICK AND DROP), TURN RIGHT THEN IMMEDIATE LEFT TO ITHENDELE DRIVE (PICK UP AND DROP),THEN LEFT TO NTUZUMA ACCESS (NHLUNGWANE) PICK AND DROP, RIGHT TO M25 ,TO HUNSLET ROAD AND RIGHT TO ABERDINE ROAD , PICK AND DROP AND RETURN TO NTUZUMA ON THE SAME ROUTE.	

GAZETTE

REGION: ALL

LGKZNG23-2017-SEP



transportDepartment:

Transport Province of KwaZulu-Natal

12.4 4. NTUZUMA TO KWAMASHU

(PICK AND DROP), RIGHT TO MADAMFANA (PICK AND DROP), RIGHT TO IBHUCE DRIVE (PICK AND DROP), LEFT TO INGCEBO DRIVE (PICK AND DROP), RIGHT TO NDIYAZANA (PICK AND DROP), LEFT INGCEBO DRIVE (PICK UP PASSENGERS), RIGHT TO INTSISHO PASS NTUZUMA POLICE STATION I TO UNNAMED ROAD RIGHT TO IBHUCE (PICK UP PASSENGERS) RIGHT TO XAMU (PICK UP), LEFT IHOBHE PICK AND DROP PASSENGERS, LEFT TO ITHENDELE DRIVE (PICK AND DROP) AND TURN TO ENGEN GARAGE WITH ITHENDELE DRIVE (PICK UP PASSENGERS) LEFT TO IVONDWE (PICK AND DROP), RIGHT TO BUHLE BODWA WALK (PICK AND DROP), RETURN WITH BUHLE BODWA WALK (PICK AND DROP), RETURN WITH BUHLE BODWA WALK (PICK AND DROP), LEFT TO ITHENDELE DRIVE (PICK AND DROP) LEFT TO IVONDWE (PICK AND DROP), RETURN AND WHEN REACHING SANDLWANA DRIVE, LE TO BHEKUZULU DRIVE (PICK AND DROP), RETURN AND WHEN REACHING SANDLWANA DRIVE, LE TO ITHENDELE DRIVE (PICK AND DROP), RETURN AND WHEN REACHING SANDLWANA DRIVE, LE TO ITHENDELE DRIVE (PICK AND DROP), RETURN AND WHEN REACHING SANDLWANA DRIVE, LE TO ITHENDELE DRIVE (PICK AND DROP), RETURN AND WHEN REACHING SANDLWANA DRIVE, LE TO ITHENDELE DRIVE (PICK AND DROP), LEFT TO XOLANI NGCOBO WALK (PICK AND DROP) RIGHT TO SIQUBUQUBU ROAD (PICK AND DROP), RIGHT TO UNNAMED ROAD (PICK AND DROP), RIGHT TO NKATHAZO ROAD (NEW ROAD-PICK AND DROP), TURN RIGHT THEN IMMEDIATE LEFT TO ITHENDE DRIVE (PICK UP AND DROP), THEN LEFT TO NTUZUMA ACCESS (NHLUNGWANE) PICK AND DROP, I ITHENDELE DRIVE , JOIN LINDA ROAD (NO PICKING UP AND DROPPING OF PASSENGERS) RIGHT TO BHEJANE ROAD (NO PICKING AND DROPPING) LEFT TO LINDA NZAMA ROAD , INTO KWAMASHU T/ RANK AND RETURN TO NTUZUMA ON THE SAME ROUTE.	EFT TO BACK D CK T T VE LE JTO O
 12.5 5. NTUZUMA TO UMHLANGA ROCKS FROM NTUZUMA TAXI RANK TO IHOBHE ROAD LEFT TO MBALANE ROAD (PICK UP PASSENGERS), TO IBHUCE DRIVE PICK AND DROP, RIGHT TO INGCEBO DRIVE PICK AND DROP, RIGHT TO MTHEL (PICK AND DROP), RIGHT TO MADAMFANA (PICK AND DROP), RIGHT TO IBHUCE DRIVE (PICK AND DROP), LEFT TO INGCEBO DRIVE (PICK AND DROP), RIGHT TO NDIYAZANA (PICK AND DROP), LEFT INGCEBO DRIVE (PICK UP PASSENGERS), RIGHT TO INTSISHO PASS NTUZUMA POLICE STATION I TO UNNAMED ROAD RIGHT TO IBHUCE (PICK UP PASSENGERS) RIGHT TO XAMU (PICK UP), LEFT IHOBHE PICK AND DROP PASSENGERS), LEFT TO ITHENDELE DRIVE (PICK AND DROP) AND TURN ENGEN GARAGE WITH ITHENDELE DRIVE (PICK UP PASSENGERS) LEFT TO IVONDWE (PICK AND DROP), RIGHT TO BUHLE BODWA WALK (PICK UP PASSENGERS) LEFT TO IVONDWE (PICK AND DROP), RIGHT TO BUHLE BODWA WALK (PICK AND DROP), RETURN WITH BUHLE BODWA WALK (P AND DROP) LEFT TO IVONDWE (PICK AND DROP), LEFT TO ITHENDELE DRIVE (PICK AND DROP) LI TO BHEKUZULU DRIVE (PICK AND DROP), RETURN AND WHEN REACHING SANDLWANA DRIVE, LE TO ITHENDELE DRIVE (PICK AND DROP), RETURN AND WHEN REACHING SANDLWANA DRIVE, LE TO ITHENDELE DRIVE (PICK AND DROP), LEFT TO XUMA TAXI RANK, LEFT TO KING DINUZULU DR (PICK AND DROP), AND TURN BACK TO SINAMUVA DRIVE (PICK AND DROP), RETURN TO KING DINUZULU DRIVE (PICK AND DROP), LEFT TO XOLANI NGCOBO WALK (PICK AND DROP), RIGHT TO SIQUBUQUBU ROAD (PICK AND DROP), LEFT TO NUNAMED ROAD (PICK AND DROP), RIGHT TO NKATHAZO ROAD (NEW ROAD- PICK AND DROP), TURN RIGHT THEN IMMEDIATE LEFT TO ITHEND DRIVE (PICK UP AND DROP). THEN LEFT TO MILANGA ROCKS (NHLUNGWANE) PICK AND DROP, RIGHT TO M25, LEFT TO N2, LEFT TO M41, RIGHT WITH M41 AND OFF RAMP TO M12, LEFT WITH N INTO TRAFFIC CIRCLE ,RIGHT TO UMHLANGA ROCKS DRIVE LEFT TO TANAGER WAY INTO UMHLA TAXI RANK AND RETURN TO NTUZUMA ON THE SAME ROUTE. RETURN 2 FROM UMHLANGA TAXI RANK RIGHT TO CHATWEL , RIGHT TO UMHLANGA ROCKS DRIVE , BECON LIGHTHOUSE STREET , LEFT TO M12 , RIGHT TO M41, INTO N2 , OFF RAMP, RIGHT TO	EKISI TO EFT TO TO CK FT ZLE 12, NGA



Department: Transport **Province of KwaZulu-Natal**

GAZETTE LGKZNG23-2017-SEP REGION: ALL

12.6 5. NTUZUMA TO VERULAM

FROM NTUZUMA TAXI RANK TO IHOBHE ROAD LEFT TO MBALANE ROAD (PICK UP PASSENGERS), LEFT TO IBHUCE DRIVE PICK AND DROP, RIGHT TO INGCEBO DRIVE PICK AND DROP, RIGHT TO MTHELEKISI (PICK AND DROP), RIGHT TO MADAMFANA (PICK AND DROP), RIGHT TO IBHUCE DRIVE (PICK AND DROP), LEFT TO INGCEBO DRIVE (PICK ANDDROP), RIGHT TO NDIYAZANA (PICK AND DROP), LEFT TO INGCEBO DRIVE (PICK UP PASSENGERS), RIGHT TO INTSISHO PASS NTUZUMA POLICE STATION LEFT TO UNNAMED ROAD RIGHT TO IBHUCE (PICK UP PASSENGERS) RIGHT TO XAMU (PICK UP), LEFT TO IHOBHE PICK AND DROP PASSENGERS), LEFT TO ITHENDELE DRIVE (PICK AND DROP) AND TURN BACK TO ENGEN GARAGE WITH ITHENDELE DRIVE (PICK UP PASSENGERS) LEFT TO IVONDWE (PICK AND DROP), RIGHT TO BUHLE BODWA WALK (PICK AND DROP), RETURN WITH BUHLE BODWA WALK (PICK AND DROP) LEFT TO IVONDWE (PICK AND DROP) LEFT TO ITHENDELE DRIVE (PICK AND DROP) LEFT TO BHEKUZULU DRIVE (PICK AND DROP), RETURN AND WHEN REACHING SANDLWANA DRIVE, LEFT TO ITHENDELE DRIVE (PICK AND DROP) PASS NTUZURNATAXI RANK, LEFT TO KING DINUZULU DRIVE (PICK AND DROP) AND TURN TO SINAMUVA DRIVE (PICK AND DROP), RETURN TO KING DINUZULU DRIVE (PICK AND DROP), LEFT TO XOLANI NGCOBO WALK (PICK AND DROP) RIGHT TO SIQUBUQUBU ROAD (PICK AND DROP), RIGHT TO UNNAMED ROAD (PICK AND DROP), RIGHT TO NKATHAZO ROAD (NEW ROAD-PICK ANDDROP), TURN RIGHT THEN IMMEDIATE LEFT TO ITHENDELE DRIVE (PICK UP AND DROP), THEN LEFT TO NTUZUMA ACCESS (NHLUNGWANE) PICK AND DROP, RIGHT TO M25 OFF RAMP AND TURN TO R102 (MT. EDGE COME) PASS OTTAWA (DROP OFF ONLY), LEFT TO M27 INTO IRELAND STREET TO IRELAND STREET TAXI RANK AND RETURN ON THE SAME ROUTE.

		transport		GAZETTE
9		Department: Transport		LGKZNG23-2017-SEP
	STATE STATE	Province of KwaZulu-Natal		REGION: ALL
1)	Application	Number: APP0081266	2)	Gazette Number: LGKZNG23-2017-SEP
3)	Applicant: L ID NO. 55052 Association		4)	Applicant Address: 147 AVOCA HILLS DRIVE DURBAN KWA ZULU NATAL 4360
5)		ence Holder: NOT APPLICABLE APPLICABLE	6)	Existing Licence Holder Address: NOT APPLICABLE
7)	Type of app	lication: ADD AUTHORISATIONS/ROUTES	8)	Operating Licence Number: LGKZN1403000333
9)	Vehicle Type	e: MINIBUS	10)	1 X 12 (SEATED) + 0 (STANDING)
11)		EATER NORTH		
12.1	1. NTUZU	JMA TO DURBAN		
	LEFT TO MTHELEI (PICK AN DROP), L POLICE S XAMU (P AND DRC LEFT TO WITH BU ITHENDE WHEN RI TAXI RAN (PICK ANI WALK (P PICK ANI IMMEDIA (NHLUNV	D DROP), LEFT TO INGCEBO DRIVE (PICK / EFT TO INGCEBO DRIVE (PICK UP PASSEN STATION LEFT TO UNNAMED ROAD RIGHT ICK UP), LEFT TO LHOBHE PICK AND DROP DP) AND TURN BACK TO ENGEN GARAGE V IVONDWE (PICK AND DROP), RIGHT TO BU HLE BODWA WALK (PICK AND DROP) LEFT CLE DRIVE (PICKAND DROP) LEFT TO BHEK EACHING SANDLWANA DRIVE, LEFT TO ITH NK, LEFT TO KING DINUZULU DRIVE (PICK / D DROP), RETURN TO KING DINUZULU DRIVE (D DROP), RIGHT TO NKATHAZO ROAD (NEV TE LEFT TO ITHENDELE DRIVE (PICK UP AN VANE) PICK AND DROP.	o Ing ana (f and d igers to lb p pas vith i hle e to iv uzul iende and d ve (p oad (v roa	CEBO DRIVE PICK AND DROP, RIGHT TO PICK AND DROP), RIGHT TO LBHUCE DRIVE DROP), RIGHT TO NDIYAZANA (PICK AND S), RIGHT TO INTSISHO PASS NTUZUMA HUCE (PICK UP PASSENGERS) RIGHT TO SENGERS), LEFT TO ITHENDELE DRIVE (PICK THENDELE DRIVE (PICK UP PASSENGERS) BODWA WALK (PICK AND DROP), RETURN ONDWE (PICK AND DROP), RETURN U DRIVE (PICK AND DROP), RETURN AND ELE DRIVE (PICK AND DROP) PASS NTUZUMA ROP), AND TURN BACK TO SINAMUVA DRIVE ICK AND DROP), LEFT TO VOLANI NGCOBO PICK AND DROP), RIGHT TO UNNAMED ROAD (AD- PICK AND DROP) TURN RIGHT THEN
	FROM N (M21), IN TAXI RAN		ST RO	TO M25, RIGHT TO N2, LEFT TO INANDA ROAD DAD AND PROCEED TO CENTENARY ROAD DUTE.
	LEFT TO			, LEFT TO INANDA ROAD (M21) OFF RAMP AND ENARY ROAD TAXI RANK AND RETURN TO
	ALTERNA	ATIVE THREE		
	INTO ALI			O N2, LEFT TO N3 INTO OLD DUTCH ROAD, DCCED TO SOLDIERS WAY TAXI RANK AND
	ALTERNA	ATIVE FOUR		
	ROAD, TO		t to e Drdin	BRICKFIELD, INTO POINT ROAD, RIGHT TO BAY ANCE ROAD, LEFT TO SOLDIERS WAY, RIGHT

ALL

Province of KwaZulu-Natal

GAZETTE LGKZNG23-2017-SEP REGION: ALL

12.2 2. NTUZUMA TO CROSSROAD

Transport

	FROM NTUZUMA TAXI RANK TO LHOBHE ROAD LEFT TO MBALANE ROAD (PICK UP PASSENGERS), LEFT TO IBHUCE DRIVE PICK AND DROP, RIGHT TO INGCEBO DRIVE PICK AND DROP, RIGHT TO MTHELEKISI (PICK AND DROP), RIGHT TO MADAMFANA (PICK AND DROP), RIGHT TO IBHUCE DRIVE (PICK AND DROP), LEFT TO INGCEBO DRIVE (PICK AND DROP), RIGHT TO NDIYAZANA (PICK AND DROP), LEFT TO INGCEBO DRIVE (PICK UP PASSENGERS), RIGHT TO INTSISHO PASS NTUZUMA POLICE STATION LEFT TO UNNAMED ROAD RIGHT TO IBHUCE (PICK UP PASSENGERS) RIGHT TO XAMU (PICK UP), LEFT TO LHOBHE PICK AND DROP PASSENGERS), LEFT TO ITHENDELE DRIVE(PICK AND DROP) AND TURN BACK TO ENGEN GARAGE WITH ITHENDELE DRIVE (PICK UP PASSENGERS) LEFT TO IVONDWE (PICK AND DROP), RIGHT TO BUHLE BODWA WALK (PICK AND DROP), RETURN WITH BUHLE BODWA WALK (PICK AND DROP) LEFT TO IVONDWE (PICK AND DROP), LEFT TO ITHENDELE DRIVE (PICK AND DROP) LEFT TO BHEKUZULU DRIVE (PICK AND DROP), RETURN AND WHEN REACHING SANDLWANA DRIVE, LEFT TO ITHENDELE DRIVE (PICK AND DROP), RETURN AND WHEN REACHING SANDLWANA DRIVE, LEFT TO ITHENDELE DRIVE (PICK AND DROP), RETURN AND WHEN REACHING SANDLWANA DRIVE, LEFT TO ITHENDELE DRIVE (PICK AND DROP), RETURN AND WHEN REACHING SANDLWANA DRIVE, LEFT TO ITHENDELE DRIVE (PICK AND DROP) PASS NTUZUMA TAXI RANK, LEFT TO KING DINUZULU DRIVE (PICK AND DROP), AND TURN TO SINAMUVA DRIVE (PICK AND DROP), RETURN TO KING DINUZULU DRIVE (PICK AND DROP), RIGHT TO UNNAMED ROAD (PICK AND DROP), RETURN TO KATHAZO ROAD (NEW ROAD- PICK AND DROP), TURN RIGHT THEN IMMEDIATE LEFT TO ITHENDELE DRIVE (PICK UP AND DROP), THEN LEFT TO NTUZUMA (NHLUNGWANE) PICK AND DROP, RIGHT TO M25 OFF RAMP ON CURNICK NDLOVU WAY, DROP OFF PASSENGERS RIGHT TO MALANDELA ROAD INTO CROSSROAD TAXI RANK AND RETURN ON THE SAME ROUTE.
	FROM NTUZUMA TAXI RANK TO IHOBHE ROAD LEFT TO MBALANE ROAD (PICK UP PASSENGERS), LEFT TO IBHUCE DRIVE PICK AND DROP, RIGHT TO INGCEBO DRIVE PICK AND DROP, RIGHT TO MTHELEKISI (PICK AND DROP), RIGHT TO MADAMFANA (PICK AND DROP), RIGHT TO IBHUCE DRIVE (PICK AND DROP), LEFT TO INGCEBO DRIVE (PICK AND DROP), RIGHT TO NDIYAZANA (PICK AND DROP), LEFT TO INGCEBO DRIVE (PICK UP PASSENGERS), RIGHT TO INTSISHO PASS NTUZUMA POLICE STATION LEFT TO UNNAMED ROAD RIGHT TO IBHUCE (PICK UP PASSENGERS) RIGHT TO XAMU (PICK UP), LEFT TO IHOBHE PICK AND DROP PASSENGERS), LEFT TO ITHENDELE DRIVE (PICK AND DROP) AND TURN BACK TO ENGEN GARAGE WITH ITHENDELE DRIVE (PICK UP PASSENGERS) LEFT TO IVONDWE (PICK AND DROP), RIGHT TO BUHLE BODWA WALK (PICK AND DROP), RETURN WITH BUHLE BODWA WALK (PICK AND DROP) LEFT TO IVONDWE (PICK AND DROP) LEFT TO ITHENDELE DRIVE (PICK AND DROP) LEFT TO BHEKUZULU DRIVE (PICK AND DROP), RETURN AND WHEN REACHING SANDLWANA DRIVE, LEFT TO ITHENDELE DRIVE (PICK AND DROP), RETURN AND KHEN REACHING SANDLWANA DRIVE, LEFT TO ITHENDELE DRIVE (PICK AND DROP) PASS NTUZUMA TAXI RANK, LEFT TO KING DINUZULU DRIVE (PICK AND DROP), LEFT TO XOLANI NGCOBO WALK (PICK AND DROP) RIGHT TO SIQUBUQUBU ROAD (PICK AND DROP), RIGHT TO UNNAMED ROAD (PICK AND DROP) RIGHT TO NKATHAZO ROAD (NEW ROAD- PICK AND DROP), TURN RIGHT THEN IMMEDIATE LEFT TO ITHENDELE
	DRIVE (PICK UP AND DROP), THEN LEFT TO NTUZUMA ACCESS (NHLUNGWANE) PICK AND DROP, RIGHT TO M25 , TO HUNSLET ROAD AND RIGHT TO ABERDINE ROAD , PICK AND DROP AND RETURN TO NTUZUMA ON THE SAME ROUTE.

GAZETTE

REGION: ALL

LGKZNG23-2017-SEP



transportDepartment:

Transport Province of KwaZulu-Natal

12.4 4. NTUZUMA TO KWAMASHU

(PICK AND DROP), RIGHT TO MADAMFANA (PICK AND DROP), RIGHT TO IBHUCE DRIVE (PICK AND DROP), LEFT TO INGCEBO DRIVE (PICK AND DROP), RIGHT TO NDIYAZANA (PICK AND DROP), LEFT INGCEBO DRIVE (PICK UP PASSENGERS), RIGHT TO INTSISHO PASS NTUZUMA POLICE STATION I TO UNNAMED ROAD RIGHT TO IBHUCE (PICK UP PASSENGERS) RIGHT TO XAMU (PICK UP), LEFT IHOBHE PICK AND DROP PASSENGERS, LEFT TO ITHENDELE DRIVE (PICK AND DROP) AND TURN TO ENGEN GARAGE WITH ITHENDELE DRIVE (PICK UP PASSENGERS) LEFT TO IVONDWE (PICK AND DROP), RIGHT TO BUHLE BODWA WALK (PICK AND DROP), RETURN WITH BUHLE BODWA WALK (PICK AND DROP), RETURN WITH BUHLE BODWA WALK (PICK AND DROP), LEFT TO ITHENDELE DRIVE (PICK AND DROP) LEFT TO IVONDWE (PICK AND DROP), RETURN AND WHEN REACHING SANDLWANA DRIVE, LE TO BHEKUZULU DRIVE (PICK AND DROP), RETURN AND WHEN REACHING SANDLWANA DRIVE, LE TO ITHENDELE DRIVE (PICK AND DROP), RETURN AND WHEN REACHING SANDLWANA DRIVE, LE TO ITHENDELE DRIVE (PICK AND DROP), RETURN AND WHEN REACHING SANDLWANA DRIVE, LE TO ITHENDELE DRIVE (PICK AND DROP), RETURN AND WHEN REACHING SANDLWANA DRIVE, LE TO ITHENDELE DRIVE (PICK AND DROP), LEFT TO XOLANI NGCOBO WALK (PICK AND DROP) RIGHT TO SIQUBUQUBU ROAD (PICK AND DROP), RIGHT TO UNNAMED ROAD (PICK AND DROP), RIGHT TO NKATHAZO ROAD (NEW ROAD-PICK AND DROP), TURN RIGHT THEN IMMEDIATE LEFT TO ITHENDE DRIVE (PICK UP AND DROP), THEN LEFT TO NTUZUMA ACCESS (NHLUNGWANE) PICK AND DROP, I ITHENDELE DRIVE , JOIN LINDA ROAD (NO PICKING UP AND DROPPING OF PASSENGERS) RIGHT TO BHEJANE ROAD (NO PICKING AND DROPPING) LEFT TO LINDA NZAMA ROAD , INTO KWAMASHU T/ RANK AND RETURN TO NTUZUMA ON THE SAME ROUTE.	EFT TO BACK D CK T T VE LE JTO O
 12.5 5. NTUZUMA TO UMHLANGA ROCKS FROM NTUZUMA TAXI RANK TO IHOBHE ROAD LEFT TO MBALANE ROAD (PICK UP PASSENGERS), TO IBHUCE DRIVE PICK AND DROP, RIGHT TO INGCEBO DRIVE PICK AND DROP, RIGHT TO MTHEL (PICK AND DROP), RIGHT TO MADAMFANA (PICK AND DROP), RIGHT TO IBHUCE DRIVE (PICK AND DROP), LEFT TO INGCEBO DRIVE (PICK AND DROP), RIGHT TO NDIYAZANA (PICK AND DROP), LEFT INGCEBO DRIVE (PICK UP PASSENGERS), RIGHT TO INTSISHO PASS NTUZUMA POLICE STATION I TO UNNAMED ROAD RIGHT TO IBHUCE (PICK UP PASSENGERS) RIGHT TO XAMU (PICK UP), LEFT IHOBHE PICK AND DROP PASSENGERS), LEFT TO ITHENDELE DRIVE (PICK AND DROP) AND TURN ENGEN GARAGE WITH ITHENDELE DRIVE (PICK UP PASSENGERS) LEFT TO IVONDWE (PICK AND DROP), RIGHT TO BUHLE BODWA WALK (PICK UP PASSENGERS) LEFT TO IVONDWE (PICK AND DROP), RIGHT TO BUHLE BODWA WALK (PICK AND DROP), RETURN WITH BUHLE BODWA WALK (P AND DROP) LEFT TO IVONDWE (PICK AND DROP), LEFT TO ITHENDELE DRIVE (PICK AND DROP) LI TO BHEKUZULU DRIVE (PICK AND DROP), RETURN AND WHEN REACHING SANDLWANA DRIVE, LE TO ITHENDELE DRIVE (PICK AND DROP), RETURN AND WHEN REACHING SANDLWANA DRIVE, LE TO ITHENDELE DRIVE (PICK AND DROP), LEFT TO XUMA TAXI RANK, LEFT TO KING DINUZULU DR (PICK AND DROP), AND TURN BACK TO SINAMUVA DRIVE (PICK AND DROP), RETURN TO KING DINUZULU DRIVE (PICK AND DROP), LEFT TO XOLANI NGCOBO WALK (PICK AND DROP), RIGHT TO SIQUBUQUBU ROAD (PICK AND DROP), LEFT TO NUNAMED ROAD (PICK AND DROP), RIGHT TO NKATHAZO ROAD (NEW ROAD- PICK AND DROP), TURN RIGHT THEN IMMEDIATE LEFT TO ITHEND DRIVE (PICK UP AND DROP). THEN LEFT TO MILANGA ROCKS (NHLUNGWANE) PICK AND DROP, RIGHT TO M25, LEFT TO N2, LEFT TO M41, RIGHT WITH M41 AND OFF RAMP TO M12, LEFT WITH N INTO TRAFFIC CIRCLE ,RIGHT TO UMHLANGA ROCKS DRIVE LEFT TO TANAGER WAY INTO UMHLA TAXI RANK AND RETURN TO NTUZUMA ON THE SAME ROUTE. RETURN 2 FROM UMHLANGA TAXI RANK RIGHT TO CHATWEL , RIGHT TO UMHLANGA ROCKS DRIVE , BECON LIGHTHOUSE STREET , LEFT TO M12 , RIGHT TO M41, INTO N2 , OFF RAMP, RIGHT TO	EKISI TO EFT TO TO CK FT ZLE 12, NGA

ALL STREET SALES

Province of KwaZulu-Natal

Transport

GAZETTE LGKZNG23-2017-SEP REGION: ALL

12.6 5. NTUZUMA TO VERULAM

	FROM NTUZUMA TAXI RANK TO IHOBHE ROAD LEFT TO MBALANE ROAD (PICK UP PASSENGERS), LEFT TO IBHUCE DRIVE PICK AND DROP, RIGHT TO INGCEBO DRIVE PICK AND DROP, RIGHT TO MTHELEKISI (PICK AND DROP), RIGHT TO MADAMFANA (PICK AND DROP), RIGHT TO IBHUCE DRIVE (PICK AND DROP), LEFT TO INGCEBO DRIVE (PICK ANDDROP), RIGHT TO NDIYAZANA (PICK AND DROP), LEFT TO INGCEBO DRIVE (PICK ANDDROP), RIGHT TO NDIYAZANA (PICK AND DROP), LEFT TO INGCEBO DRIVE (PICK ANDDROP), RIGHT TO NDIYAZANA (PICK AND DROP), LEFT TO INGCEBO DRIVE (PICK ANDDROP), RIGHT TO INTSISHO PASS NTUZUMA POLICE STATION LEFT TO UNNAMED ROAD RIGHT TO IBHUCE (PICK UP PASSENGERS) RIGHT TO XAMU (PICK UP), LEFT TO IHOBHE PICK AND DROP PASSENGERS), LEFT TO ITHENDELE DRIVE (PICK AND DROP) AND TURN BACK TO ENGEN GARAGE WITH ITHENDELE DRIVE (PICK UP PASSENGERS) LEFT TO IVONDWE (PICK AND DROP), RIGHT TO BUHLE BODWA WALK (PICK AND DROP), RIGHT TO BUHLE BODWA WALK (PICK AND DROP), RETURN WITH BUHLE BODWA WALK (PICK AND DROP), RETURN AND WHEN REACHING SANDLWANA DRIVE, LEFT TO ITHENDELE DRIVE (PICK AND DROP), RETURN AND WHEN REACHING SANDLWANA DRIVE, LEFT TO ITHENDELE DRIVE (PICK AND DROP), RETURN AND WHEN REACHING SANDLWANA DRIVE, LEFT TO ITHENDELE DRIVE (PICK AND DROP), RETURN AND WHEN REACHING SANDLWANA DRIVE, LEFT TO ITHENDELE DRIVE (PICK AND DROP), RETURN AND WHEN REACHING SANDLWANA DRIVE, LEFT TO ITHENDELE DRIVE (PICK AND DROP), RETURN AND WHEN REACHING SANDLWANA DRIVE, LEFT TO ITHENDELE DRIVE (PICK AND DROP), RIGHT TO XOLANI NGCOBO WALK (PICK AND DROP) RIGHT TO SIQUBUQUBU ROAD (PICK AND DROP), RIGHT TO UNNAMED ROAD (PICK AND DROP), RIGHT TO INHENDELE DRIVE (PICK AND DROP), RIGHT TO NKATHAZO ROAD (NEW ROAD-PICK ANDDROP), TURN RIGHT THEN IMMEDIATE LEFT TO ITHENDELE DRIVE (PICK UP AND DROP), THEN LEFT TO NTUZUMA ACCESS (NHLUNGWANE) PICK AND DROP, RIGHT TO MAZO ORAD (DROP OFF ONLY), LEFT TO M25 OFF RAMP AND TURN TO R102 (MT. EDGE COME) PASS OTTAWA (DROP OFF ONLY), LEFT TO M25 OFF RAMP AND TURN TO R102 (MT. EDGE COME) PASS OTTAWA (DROP OFF ONLY), LEFT TO M25 OFF RAMP AND TURN
12.7	7. NTUZUMA TO PINETOWN FROM NTUZUMA TAXI RANK TO IHOBHE ROAD LEFT TO MBALANE ROAD (PICK UP PASSENGERS), LEFT TO IBHUCE DRIVE PICK AND DROP, RIGHT TO INGCEBO DRIVE PICK AND DROP, RIGHT TO MTHELEKISI (PICK AND DROP), RIGHT TO MADAMFANA (PICK AND DROP), RIGHT TO IBHUCE DRIVE (PICK AND DROP), LEFT TO INGCEBO DRIVE (PICK AND DROP), RIGHT TO NDIYAZANA (PICK AND DROP), LEFT TO INGCEBO DRIVE (PICK UP PASSENGERS), RIGHT TO INTSISHO PASS NTUZUMA POLICE STATION LEFT TO UNNAMED ROAD RIGHT TO IBHUCE (PICK UP PASSENGERS) RIGHT TO XAMU (PICK UP), LEFT TO IHOBHE (PICK AND DROP PASSENGERS), LEFT TO ITHENDELE DRIVE (PICK AND DROP) AND TURN TO ENGEN GARAGE WITH ITHENDELE DRIVE (PICK UP PASSENGERS) LEFT TO IVONDWE (PICK AND DROP), RIGHT TO BUHLE BODWA WALK (PICK AND DROP), RETURN WITH BUHLE BODWA WALK (PICK AND DROP) LEFT TO IVONDWE (PICK AND DROP) LEFT TO ITHENDELE DRIVE (PICK AND DROP) LEFT TO ITHENDELE DRIVE (PICK AND DROP), RETURN AND WHEN REACHING SANDLWANA DRIVE, LEFT TO ITHENDELE DRIVE (PICK AND DROP), RETURN AND WHEN REACHING SANDLWANA DRIVE, LEFT TO ITHENDELE DRIVE (PICK AND DROP), PASS NTUZUMA TAXI RANK, LEFT TO KING DINUZULU DRIVE (PICK AND DROP), LEFT TO XOLANI NGCOBO WALK (PICK AND DROP), RIGHT TO NKATHAZO ROAD (NEW ROAD-PICK AND DROP), LEFT TO UNNAMED ROAD (PICK AND DROP), RIGHT TO NKATHAZO ROAD (NEW ROAD-PICK AND DROP), LEFT TO MONDA ACCESS (NHLUNGWANE) PICK AND DROP, RIGHT TO NKATHAZO ROAD (NEW ROAD-PICK AND DROP), LEFT TO XOLANI NGCOBO WALK (PICK AND DROP, RIGHT TO NKATHAZO ROAD (NEW ROAD-PICK AND DROP), RIGHT TO UNNAMED ROAD (PICK AND DROP, RIGHT TO NTUZUMA ACCESS RIGHT TO N2, OFF RAMP TO M19, INTO ST. JOHNS AVENUE RIGHT TO JOSIAH GUMEDE ROAD LEFT TO MOODIE STREET , RIGHT TO HILL STREET , INTO HILL STREET TAXI RANK AND RETURN ON THE SAME ROUTE. RETURN FROM HILL STREET TAXI RANK , LEFT TO MOODIE STREET, RIGHT TO JOSIAH GUMEDE STREET, LEFT TO BERMS ROAD, RIGHT TO ITHENDELE DRIVE , PICK AND DROP PASS NKATHAZO ROAD, PICK AND DROP AROUND NTUZUMA UNITS UNTLL REACHING NTUZUMA TAXI RANK.

K		transport				
2		transport Department:				
		Transport		LGKZNG23-2017-SEP		
	AN AND MALE SAUL	Province of KwaZulu-Natal		REGION: ALL		
1)	Application N	Number: APP0081272	2)	Gazette Number: LGKZNG23-2017-SEP		
3)	Applicant: S ID NO. 52091 Association:		4)	Applicant Address: E621 MZILIKAZI ROAD KWAMASHU DURBAN KWA-ZULU NATAL 4360		
5)	Existing Lice ID NO. NOT A	ence Holder: NOT APPLICABLE APPLICABLE	6)	Existing Licence Holder Address: NOT APPLICABLE		
7)	Type of appli	ication: ADD AUTHORISATIONS/ROUTES	8)	Operating Licence Number: LGKZN1403000570		
9)	Vehicle Type	: MINIBUS	10)	1 X 15 (SEATED) + 0 (STANDING)		
11)	Region: GRE	ATER NORTH				
12.1	1. NTUZU	MA TO DURBAN				
	FROM NTUZUMA TAXI RANK TO LHOBHE ROAD LEFT TO MBALANE ROAD (PICK UP PASSENGERS), LEFT TO LBHUCE DRIVE PICK AND DROP, RIGHT TO INGCEBO DRIVE PICK AND DROP, RIGHT TO MTHELEKISI (PICK AND DROP), RIGHT TO MADAMFANA (PICK AND DROP), RIGHT TO LBHUCE DRIVE (PICK AND DROP), LEFT TO INGCEBO DRIVE (PICK AND DROP), RIGHT TO NDIYAZANA (PICK AND DROP), LEFT TO INGCEBO DRIVE (PICK UP PASSENGERS), RIGHT TO INTSISHO PASS NTUZUMA POLICE STATION LEFT TO UNNAMED ROAD RIGHT TO LBHUCE (PICK UP PASSENGERS) RIGHT TO XAMU (PICK UP), LEFT TO LHOBHE PICK AND DROP PASSENGERS), LEFT TO ITHENDELE DRIVE (PICK AND DROP) AND TURN BACK TO ENGEN GARAGE WITH ITHENDELE DRIVE (PICK UP PASSENGERS) LEFT TO IVONDWE (PICK AND DROP), RIGHT TO BUHLE BODWA WALK (PICK AND DROP), RETURN WITH BUHLE BODWA WALK (PICK AND DROP) LEFT TO IVONDWE (PICK AND DROP) LEFT TO ITHENDELE DRIVE (PICKAND DROP) LEFT TO BHEKUZULU DRIVE (PICK AND DROP), RETURN AND WHEN REACHING SANDLWANA DRIVE, LEFT TO ITHENDELE DRIVE (PICK AND DROP) PASS NTUZUMA TAXI RANK, LEFT TO KING DINUZULU DRIVE (PICK AND DROP), ART TO SIQUBUQUBU ROAD (PICK AND DROP), LEFT TO XOLANI NGCOBO WALK (PICK AND DROP), RIGHT TO SIQUBUQUBU ROAD (PICK AND DROP), RIGHT TO UNNAMED ROAD (PICK AND DROP), RIGHT TO SIQUBUQUBU ROAD (PICK AND DROP), RIGHT TO UNNAMED ROAD (PICK AND DROP), RIGHT TO NKATHAZO ROAD (NEW ROAD- PICK AND DROP) TURN RIGHT THEN IMMEDIATE LEFT TO ITHENDELE DRIVE (PICK AND DROP), RIGHT TO UNNAMED ROAD (PICK AND DROP), RIGHT TO NKATHAZO ROAD (NEW ROAD- PICK AND DROP) TURN RIGHT THEN IMMEDIATE LEFT TO ITHENDELE DRIVE (PICK AND DROP), RIGHT TO UNNAMED ROAD (PICK AND DROP), RIGHT TO NKATHAZO ROAD (NEW ROAD- PICK AND DROP) TURN RIGHT THEN IMMEDIATE LEFT TO ITHENDELE DRIVE (PICK UP AND DROP), THEN LEFT TO NTUZUMA ACCESS (NHLUNWANE) PICK AND DROP.					
	ALTERNATIVE ONE FROM NTUZUMA ACCESS (NHLUNGWANE) TURN RIGHT TO M25, RIGHT TO N2, LEFT TO INANDA ROAD (M21), INTO SEA COW LAKE, RIGHT TO NORTH COAST ROAD AND PROCEED TO CENTENARY ROAD TAXI RANK AND RETURN TO NTUZUMA ON THE SAME ROUTE. ALTERNATIVE TWO					
	FROM NTUZUMA ACCESS, TURN RIGHT TO M25, INTO N2, LEFT TO INANDA ROAD (M21) OFF RAMP AND LEFT TO UMNGENI ROAD (M19), AND PROCEED TO CENTENARY ROAD TAXI RANK AND RETURN TO NTUZUMA ON THE SAME ROUTE.					
	ALTERNA	TIVE THREE				
	FROM NTUZUMA ACCESS TURN RIGHT TO M25, RIGHT TO N2, LEFT TO N3 INTO OLD DUTCH ROAD, INTO ALICE STREET, RIGHT TO SOLDIERS WAY AND PROCCED TO SOLDIERS WAY TAXI RANK AND RETURN TO NTUZUMA ON THE SAME ROUTE.					
	ALTERNA	ALTERNATIVE FOUR				
	FROM NTUZUMA ACCESS (NHLUNGWANE), RIGHT TO M25, RIGHT TO N2, RIGHT TO NORTH COAST ROAD, TO UMNGENI LEFT TO ARGYLE ROAD, RIGHT TO BRICKFIELD, INTO POINT ROAD, RIGHT TO BAY TERRACE, RIGHT TO STANGER STREET, LEFT TO ORDINANCE ROAD, LEFT TO SOLDIERS WAY, RIGHT TO QUEEN STREET, RIGHT TO FIELD STREET AND PROCEED TO SOLDI					

ALL

Province of KwaZulu-Natal

GAZETTE LGKZNG23-2017-SEP REGION: ALL

12.2 2. NTUZUMA TO CROSSROAD

Transport

	FROM NTUZUMA TAXI RANK TO LHOBHE ROAD LEFT TO MBALANE ROAD (PICK UP PASSENGERS), LEFT TO IBHUCE DRIVE PICK AND DROP, RIGHT TO INGCEBO DRIVE PICK AND DROP, RIGHT TO MTHELEKISI (PICK AND DROP), RIGHT TO MADAMFANA (PICK AND DROP), RIGHT TO IBHUCE DRIVE (PICK AND DROP), LEFT TO INGCEBO DRIVE (PICK AND DROP), RIGHT TO NDIYAZANA (PICK AND DROP), LEFT TO INGCEBO DRIVE (PICK UP PASSENGERS), RIGHT TO INTSISHO PASS NTUZUMA POLICE STATION LEFT TO UNNAMED ROAD RIGHT TO IBHUCE (PICK UP PASSENGERS) RIGHT TO XAMU (PICK UP), LEFT TO LHOBHE PICK AND DROP PASSENGERS), LEFT TO ITHENDELE DRIVE(PICK AND DROP) AND TURN BACK TO ENGEN GARAGE WITH ITHENDELE DRIVE (PICK UP PASSENGERS) LEFT TO IVONDWE (PICK AND DROP), RIGHT TO BUHLE BODWA WALK (PICK AND DROP), RETURN WITH BUHLE BODWA WALK (PICK AND DROP) LEFT TO IVONDWE (PICK AND DROP), LEFT TO ITHENDELE DRIVE (PICK AND DROP) LEFT TO BHEKUZULU DRIVE (PICK AND DROP), RETURN AND WHEN REACHING SANDLWANA DRIVE, LEFT TO ITHENDELE DRIVE (PICK AND DROP), RETURN AND WHEN REACHING SANDLWANA DRIVE, LEFT TO ITHENDELE DRIVE (PICK AND DROP), RETURN AND WHEN REACHING SANDLWANA DRIVE, LEFT TO ITHENDELE DRIVE (PICK AND DROP) PASS NTUZUMA TAXI RANK, LEFT TO KING DINUZULU DRIVE (PICK AND DROP), AND TURN TO SINAMUVA DRIVE (PICK AND DROP), RETURN TO KING DINUZULU DRIVE (PICK AND DROP), LEFT TO UNNAMED ROAD (PICK AND DROP), RIGHT TO NKATHAZO ROAD (NEW ROAD - PICK AND DROP), TURN RIGHT THEN IMMEDIATE LEFT TO ITHENDELE DRIVE (PICK UP AND DROP), THEN LEFT TO NTUZUMA (NHLUNGWANE) PICK AND DROP, RIGHT TO M25 OFF RAMP ON CURNICK NDLOVU WAY, DROP OFF PASSENGERS RIGHT TO MALANDELA ROAD INTO CROSSROAD TAXI RANK AND RETURN ON THE SAME ROUTE.	
	FROM NTUZUMA TAXI RANK TO IHOBHE ROAD LEFT TO MBALANE ROAD (PICK UP PASSENGERS), LEFT TO IBHUCE DRIVE PICK AND DROP, RIGHT TO INGCEBO DRIVE PICK AND DROP, RIGHT TO MTHELEKISI (PICK AND DROP), RIGHT TO MADAMFANA (PICK AND DROP), RIGHT TO IBHUCE DRIVE (PICK AND DROP), LEFT TO INGCEBO DRIVE (PICK AND DROP), RIGHT TO NDIYAZANA (PICK AND DROP), LEFT TO INGCEBO DRIVE (PICK UP PASSENGERS), RIGHT TO INTSISHO PASS NTUZUMA POLICE STATION LEFT TO UNNAMED ROAD RIGHT TO IBHUCE (PICK UP PASSENGERS) RIGHT TO XAMU (PICK UP), LEFT TO IHOBHE PICK AND DROP PASSENGERS), LEFT TO ITHENDELE DRIVE (PICK AND DROP) AND TURN BACK TO ENGEN GARAGE WITH ITHENDELE DRIVE (PICK UP PASSENGERS) LEFT TO IVONDWE (PICK AND DROP), RIGHT TO BUHLE BODWA WALK (PICK AND DROP), RETURN WITH BUHLE BODWA WALK (PICK AND DROP) LEFT TO IVONDWE (PICK AND DROP) LEFT TO ITHENDELE DRIVE (PICK AND DROP) LEFT TO BHEKUZULU DRIVE (PICK AND DROP), RETURN AND WHEN REACHING SANDLWANA DRIVE, LEFT TO ITHENDELE DRIVE (PICK AND DROP), RETURN AND KHEN REACHING SANDLWANA DRIVE, LEFT TO ITHENDELE DRIVE (PICK AND DROP) PASS NTUZUMA TAXI RANK, LEFT TO KING DINUZULU DRIVE (PICK AND DROP), AND TURN TO SINAMUVA DRIVE (PICK AND DROP), RETURN TO KING DINUZULU DRIVE (PICK AND DROP), LEFT TO UNNAMED ROAD (PICK AND DROP) RIGHT TO SIQUBUQUBU ROAD (PICK AND DROP), RIGHT TO UNNAMED ROAD (PICK AND DROP) RIGHT TO NKATHAZO ROAD (NEW ROAD- PICK AND DROP), TURN RIGHT THEN IMMEDIATE LEFT TO ITHENDELE	
	DRIVE (PICK UP AND DROP), THEN LEFT TO NTUZUMA ACCESS (NHLUNGWANE) PICK AND DROP, RIGHT TO M25 ,TO HUNSLET ROAD AND RIGHT TO ABERDINE ROAD , PICK AND DROP AND RETURN TO NTUZUMA ON THE SAME ROUTE.	

GAZETTE

REGION: ALL

LGKZNG23-2017-SEP



transport
Department:

Transport Province of KwaZulu-Natal

12.4 4. NTUZUMA TO KWAMASHU

FROM NTUZUMA TAXI RANK TO IHOBHE ROAD LEFT TO MBALANE ROAD (PICK UP PASSENGERS), LEFT TO IBHUCE DRIVE PICK AND DROP, RIGHT TO MADAMFANA (PICK AND DROP), RIGHT TO IBHUCE DRIVE (PICK AND DROP), RIGHT TO MADAMFANA (PICK AND DROP), RIGHT TO IBHUCE DRIVE (PICK AND DROP), LEFT TO INGCEBO DRIVE (PICK AND DROP), RIGHT TO NDIYAZANA (PICK AND DROP), LEFT TO INGCEBO DRIVE (PICK UP PASSENGERS), RIGHT TO INTSISHO PASS NTUZUMA POLICE STATION LEFT TO UNNAMED ROAD RIGHT TO IBHUCE (PICK UP PASSENGERS), RIGHT TO XAMU (PICK UP), LEFT TO IHOBHE PICK AND DROP PASSENGERS, LEFT TO ITHENDELE DRIVE (PICK AND DROP) AND TURN BACK TO ENGEN GARAGE WITH ITHENDELE DRIVE (PICK UP PASSENGERS) LEFT TO IVONDWE (PICK AND DROP), RIGHT TO SUHLE BODWA WALK (PICK AND DROP), RETURN WITH BUHLE BODWA WALK (PICK AND DROP), RIGHT TO IVONDWE (PICK AND DROP) LEFT TO ITHENDELE DRIVE (PICK AND DROP) LEFT TO TO BHEKUZULU DRIVE (PICK AND DROP), RETURN AND WHEN REACHING SANDLWANA DRIVE, LEFT TO ITHENDELE DRIVE (PICK AND DROP), RETURN AND WHEN REACHING SANDLWANA DRIVE, LEFT TO ITHENDELE DRIVE (PICK AND DROP), RETURN AND WHEN REACHING SANDLWANA DRIVE, LEFT TO ITHENDELE DRIVE (PICK AND DROP), LEFT TO SINAMUVA DRIVE (PICK AND DROP), RETURN TO KING DINUZULU DRIVE (PICK AND DROP), RETT TO XOLANI NGCOBO WALK (PICK AND DROP), RIGHT TO SIQUBUQUBU ROAD (PICK AND DROP), REGHT TO VNNAMED ROAD (PICK AND DROP), RIGHT TO NNAATAZO ROAD (NEW ROAD-PICK AND DROP), TURN RIGHT THEN IMMEDIATE LEFT TO ITHENDELE DRIVE (PICK AND DROP), RIGHT TO UNNAMED ROAD (PICK AND DROP), RIGHT TO SIQUBUQUBU ROAD (NEW ROAD-PICK AND DROP), TURN RIGHT THEN IMMEDIATE LEFT TO ITHENDELE DRIVE (PICK AND DROP), RIGHT TO SIQUBUQUBU ROAD (NEW ROAD-PICK AND DROP), TURN RIGHT THEN IMMEDIATE LEFT TO ITHENDELE DRIVE (PICK AND DROP), RIGHT TO UNNAMED ROAD (PICK AND DROP), RIGHT TO SIQUBUQUBU ROAD (NEW ROAD-PICK AND DROP), TURN RIGHT THEN IMMEDIATE LEFT TO ITHENDELE DRIVE (PICK AND DROP), THEN LEFT TO NTUZUMA ACCESS (NHLUNGWANE) PICK AND DROP, INTO ITHENDELE DRIVE (PICK ND DROP), THEN LEFT TO LINDA NZAMA ROAD , INT
FROM NTUZUMA TAXI RANK TO IHOBHE ROAD LEFT TO MBALANE ROAD (PICK UP PASSENGERS), LEFT TO IBHUCE DRIVE PICK AND DROP, RIGHT TO INGCEBO DRIVE PICK AND DROP, RIGHT TO MTHELEKISI (PICK AND DROP), RIGHT TO MADAMFANA (PICK AND DROP), RIGHT TO IBHUCE DRIVE (PICK AND DROP), LEFT TO INGCEBO DRIVE (PICK AND DROP), RIGHT TO NDIYAZANA (PICK AND DROP), LEFT TO INGCEBO DRIVE (PICK UP PASSENGERS), RIGHT TO INTSISHO PASS NTUZUMA POLICE STATION LEFT TO UNNAMED ROAD RIGHT TO IBHUCE (PICK UP PASSENGERS) RIGHT TO XAMU (PICK UP), LEFT TO IHOBHE PICK AND DROP PASSENGERS), LEFT TO ITHENDELE DRIVE (PICK AND DROP) AND TURN TO ENCENCENCENCENCE (PICK UP PASSENGERS) LEFT TO NONDWE (PICK AND DROP) AND TURN TO
ENGEN GARAGE WITH ITHENDELE DRIVE (PICK UP PASSENGERS) LEFT TO IVONDWE (PICK AND DROP), RIGHT TO BUHLE BODWA WALK (PICK AND DROP), RETURN WITH BUHLE BODWA WALK (PICK AND DROP) LEFT TO IVONDWE (PICK AND DROP), LEFT TO ITHENDELE DRIVE (PICK AND DROP) LEFT TO BHEKUZULU DRIVE (PICK AND DROP), RETURN AND WHEN REACHING SANDLWANA DRIVE, LEFT TO ITHENDELE DRIVE (PICK AND DROP) PASS NTUZUMA TAXI RANK, LEFT TO KING DINUZULU DRIVE (PICK AND DROP) PASS NTUZUMA TAXI RANK, LEFT TO KING DINUZULU DRIVE (PICK AND DROP), LEFT TO XOLANI NGCOBO WALK (PICK AND DROP) RIGHT TO SIQUBUQUBU ROAD (PICK AND DROP), LEFT TO XOLANI NGCOBO WALK (PICK AND DROP) RIGHT TO NKATHAZO ROAD (NEW ROAD- PICK AND DROP), TURN RIGHT THEN IMMEDIATE LEFT TO ITHENDELE DRIVE (PICK UP AND DROP), THEN LEFT TO NTUZUMA ACCESS (NHLUNGWANE) PICK AND DROP, RIGHT TO M41, RIGHT WITH M41 AND OFF RAMP TO M12, LEFT WITH M12, INTO TRAFFIC CIRCLE ,RIGHT TO UMHLANGA ROCKS DRIVE LEFT TO TANAGER WAY INTO UMHLANGA TAXI RANK AND RETURN TO NTUZUMA ON THE SAME ROUTE.
RETURN 2 FROM UMHLANGA TAXI RANK RIGHT TO CHATWEL , RIGHT TO UMHLANGA ROCKS DRIVE , BECOMES LIGHTHOUSE STREET , LEFT TO M12 , RIGHT TO M41 , INTO N2 , OFF RAMP, RIGHT TO M25.



Province of KwaZulu-Natal

Transport

GAZETTE LGKZNG23-2017-SEP REGION: ALL

12.6	5. NTUZUMA TO VERULAM
	FROM NTUZUMA TAXI RANK TO IHOBHE ROAD LEFT TO MBALANE ROAD (PICK UP PASSENGERS), LEFT TO IBHUCE DRIVE PICK AND DROP, RIGHT TO INGCEBO DRIVE PICK AND DROP, RIGHT TO MTHELEKISI (PICK AND DROP), RIGHT TO MADAMFANA (PICK AND DROP), RIGHT TO IBHUCE DRIVE (PICK AND DROP), LEFT TO INGCEBO DRIVE (PICK ANDDROP), RIGHT TO NDIYAZANA (PICK AND DROP), LEFT TO INGCEBO DRIVE (PICK UP PASSENGERS), RIGHT TO INTSISHO PASS NTUZUMA POLICE STATION LEFT TO UNNAMED ROAD RIGHT TO IBHUCE (PICK UP PASSENGERS) RIGHT TO XAMU (PICK UP), LEFT TO IHOBHE PICK AND DROP PASSENGERS), LEFT TO ITHENDELE DRIVE (PICK AND DROP) AND TURN BACK TO ENGEN GARAGE WITH ITHENDELE DRIVE (PICK UP PASSENGERS) LEFT TO IVONDWE (PICK AND DROP), RIGHT TO BUHLE BODWA WALK (PICK AND DROP), RETURN WITH BUHLE BODWA WALK (PICK AND DROP) LEFT TO IVONDWE (PICK AND DROP) LEFT TO ITHENDELE DRIVE (PICK AND DROP) LEFT TO BHEKUZULU DRIVE (PICK AND DROP), RETURN AND WHEN REACHING SANDLWANA DRIVE, LEFT TO ITHENDELE DRIVE (PICK AND DROP), RETURN AND WHEN REACHING SANDLWANA DRIVE, LEFT TO ITHENDELE DRIVE (PICK AND DROP), RETURN AND WHEN REACHING SANDLWANA DRIVE, LEFT TO ITHENDELE DRIVE (PICK AND DROP), RETURN ATXI RANK, LEFT TO KING DINUZULU DRIVE (PICK AND DROP) AND TURN TO SINAMUVA DRIVE (PICK AND DROP), RETURN TO KING DINUZULU DRIVE (PICK AND DROP), RIGHT TO UNNAMED ROAD (PICK AND DROP) RIGHT TO SIQUBUQUBU ROAD (PICK AND DROP), RIGHT TO UNNAMED ROAD (PICK AND DROP), RIGHT TO NKATHAZO ROAD (NEW ROAD-PICK ANDDROP), TURN RIGHT THEN IMMEDIATE LEFT TO ITHENDELE DRIVE (PICK UP AND DROP), THEN LEFT TO NTUZUMA ACCESS (NHLUNGWANE) PICK AND DROP, RIGHT TO M25 OFF RAMP AND TURN TO R102 (MT. EDGE COME) PASS OTTAWA (DROP OFF ONLY) , LEFT TO M27 INTO IRELAND STREET TO IRELAND STREET TAXI RANK AND RETURN ON THE SAME ROUTE.
12.7	7. NTUZUMA TO PINETOWN
	FROM NTUZUMA TAXI RANK TO IHOBHE ROAD LEFT TO MBALANE ROAD (PICK UP PASSENGERS), LEFT TO IBHUCE DRIVE PICK AND DROP, RIGHT TO INGCEBO DRIVE PICK AND DROP, RIGHT TO MTHELEKISI (PICK AND DROP), RIGHT TO MADAMFANA (PICK AND DROP), RIGHT TO NDIYAZANA (PICK AND DROP), LEFT TO INGCEBO DRIVE (PICK UP PASSENGERS), RIGHT TO INTSISHO PASS NTUZUMA POLICE STATION LEFT TO UNNAMED ROAD RIGHT TO IBHUCE (PICK UP PASSENGERS) RIGHT TO XAMU (PICK UP), LEFT TO IHOBHE (PICK AND DROP PASSENGERS), LEFT TO ITHENDELE DRIVE (PICK AND DROP) AND TURN TO ENGEN GARAGE WITH ITHENDELE DRIVE (PICK UP PASSENGERS) REFT TO IVONDWE (PICK AND DROP), RIGHT TO BUHLE BODWA WALK (PICK AND DROP), RETURN WITH BUHLE BODWA WALK (PICK AND DROP), LEFT TO IVONDWE (PICK AND DROP) LEFT TO ITHENDELE DRIVE (PICK AND DROP) LEFT TO BHEKUZULU DRIVE (PICK AND DROP), RETURN AND WHEN REACHING SANDLWANA DRIVE, LEFT TO BHEKUZULU DRIVE (PICK AND DROP), RETURN AND WHEN REACHING SANDLWANA DRIVE, LEFT TO ITHENDELE DRIVE (PICK AND DROP), RETURN AND WHEN REACHING SANDLWANA DRIVE, LEFT TO ITHENDELE DRIVE (PICK AND DROP), RETURN AND WHEN REACHING SANDLWANA DRIVE, LEFT TO ITHENDELE DRIVE (PICK AND DROP), RETURN AND WHEN REACHING SANDLWANA DRIVE, LEFT TO ITHENDELE DRIVE (PICK AND DROP), RETURN AND WHEN REACHING SANDLWANA DRIVE, LEFT TO TITHENDELE DRIVE (PICK AND DROP), RETURN AND WHEN REACHING SANDLWANA DRIVE, LEFT TO TITHENDELE DRIVE (PICK AND DROP), RETURN AND WHEN REACHING SANDLWANA DRIVE, LEFT TO THENDELE DRIVE (PICK AND DROP), RETURN AND KETURN TO KING DINUZULU DRIVE (PICK AND DROP), NO TUNNAMED ROAD (PICK AND DROP), RIGHT TO NKATHAZO ROAD (NEW ROAD-PICK AND DROP), TURN RIGHT THEN IMMEDIATE LEFT TO ITHENDELE DRIVE (PICK UP AND DROP), THEN LEFT TO NTUZUMA ACCESS (NHLUNGWANE) PICK AND DROP, RIGHT TO M25, RIGHT TO N2, OFF RAMP TO M19, INTO ST. JOHNS AVENUE RIGHT TO JOSIAH GUMEDE STREET, LEFT TO MOODIE STREET , RIGHT TO HILL STREET , INTO HILL STREET TAXI RANK AND RETURN ON THE SAME ROUTE. RETURN FROM HILL STREET TAXI RANK , LEFT TO MOODIE STREET, RIGHT TO JOSIAH GUMEDE STREET,

		transport		GAZETTE
9		Department: Transport		LGKZNG23-2017-SEP
-	SUSSERVICE SUIT	Province of KwaZulu-Natal		REGION: ALL
1)	Application	Number: APP0081274	2)	Gazette Number: LGKZNG23-2017-SEP
3)	Applicant: R ID NO. 65103 Association		4)	Applicant Address: 36 HARRISON-DRIVE GLEN-HILLS DURBAN NORTH 4051
5)		ence Holder: NOT APPLICABLE APPLICABLE	6)	Existing Licence Holder Address: NOT APPLICABLE
7)	Type of app	lication: ADD AUTHORISATIONS/ROUTES	8)	Operating Licence Number: LGKZN1403000082
9)	Vehicle Type	e: MINIBUS	10)	1 X 15 (SEATED) + 0 (STANDING)
11)		EATER NORTH		
12.1	1. NTUZU	JMA TO DURBAN		
	LEFT TO MTHELEI (PICK AN DROP), L POLICE S XAMU (P AND DRC LEFT TO WITH BU ITHENDE WHEN RI TAXI RAN (PICK AN WALK (P PICK ANI IMMEDIA (NHLUNV	D DROP), LEFT TO INGCEBO DRIVE (PICK / EFT TO INGCEBO DRIVE (PICK UP PASSEN STATION LEFT TO UNNAMED ROAD RIGHT ICK UP), LEFT TO LHOBHE PICK AND DROI DP) AND TURN BACK TO ENGEN GARAGE V IVONDWE (PICK AND DROP), RIGHT TO BU HLE BODWA WALK (PICK AND DROP) LEFT CLE DRIVE (PICKAND DROP) LEFT TO BHEK EACHING SANDLWANA DRIVE, LEFT TO ITH NK, LEFT TO KING DINUZULU DRIVE (PICK / D DROP), RETURN TO KING DINUZULU DRIVE (D DROP), RIGHT TO NKATHAZO ROAD (NEV TE LEFT TO ITHENDELE DRIVE (PICK UP AN VANE) PICK AND DROP.	o Ing ana (I and d igers to lb p pas vith i ihle e to iv uzul iende and d ive (P oad (v roa	CEBO DRIVE PICK AND DROP, RIGHT TO PICK AND DROP), RIGHT TO LBHUCE DRIVE DROP), RIGHT TO NDIYAZANA (PICK AND S), RIGHT TO INTSISHO PASS NTUZUMA BHUCE (PICK UP PASSENGERS) RIGHT TO SSENGERS), LEFT TO ITHENDELE DRIVE (PICK THENDELE DRIVE (PICK UP PASSENGERS) BODWA WALK (PICK AND DROP), RETURN /ONDWE (PICK AND DROP), RETURN AND ELE DRIVE (PICK AND DROP), RETURN AND ELE DRIVE (PICK AND DROP) PASS NTUZUMA DROP), AND TURN BACK TO SINAMUVA DRIVE PICK AND DROP), LEFT TO VOLANI NGCOBO PICK AND DROP), RIGHT TO UNNAMED ROAD (AD- PICK AND DROP) TURN RIGHT THEN
	FROM NT (M21), IN TAXI RAN		ST RO	TO M25, RIGHT TO N2, LEFT TO INANDA ROAD OAD AND PROCEED TO CENTENARY ROAD DUTE.
	LEFT TO		-	2, LEFT TO INANDA ROAD (M21) OFF RAMP AND FENARY ROAD TAXI RANK AND RETURN TO
	ALTERNA	ATIVE THREE		
	INTO ALI			O N2, LEFT TO N3 INTO OLD DUTCH ROAD, DCCED TO SOLDIERS WAY TAXI RANK AND
	ALTERNA	ATIVE FOUR		
	ROAD, TO	O UMNGENI LEFT TO ARGYLE ROAD, RIGH	t to e Drdin	25, RIGHT TO N2, RIGHT TO NORTH COAST BRICKFIELD, INTO POINT ROAD, RIGHT TO BAY IANCE ROAD, LEFT TO SOLDIERS WAY, RIGHT CEED TO SOLDI

Province of KwaZulu-Natal

GAZETTE LGKZNG23-2017-SEP REGION: ALL

12.2 2. NTUZUMA TO CROSSROAD

Transport

	FROM NTUZUMA TAXI RANK TO LHOBHE ROAD LEFT TO MBALANE ROAD (PICK UP PASSENGERS), LEFT TO IBHUCE DRIVE PICK AND DROP, RIGHT TO INGCEBO DRIVE PICK AND DROP, RIGHT TO MTHELEKISI (PICK AND DROP), RIGHT TO MADAMFANA (PICK AND DROP), RIGHT TO IBHUCE DRIVE (PICK AND DROP), LEFT TO INGCEBO DRIVE (PICK AND DROP), RIGHT TO NDIYAZANA (PICK AND DROP), LEFT TO INGCEBO DRIVE (PICK UP PASSENGERS), RIGHT TO INTSISHO PASS NTUZUMA POLICE STATION LEFT TO UNNAMED ROAD RIGHT TO IBHUCE (PICK UP PASSENGERS) RIGHT TO XAMU (PICK UP), LEFT TO LHOBHE PICK AND DROP PASSENGERS), LEFT TO ITHENDELE DRIVE(PICK AND DROP) AND TURN BACK TO ENGEN GARAGE WITH ITHENDELE DRIVE (PICK UP PASSENGERS) LEFT TO IVONDWE (PICK AND DROP), RIGHT TO BUHLE BODWA WALK (PICK AND DROP), RETURN WITH BUHLE BODWA WALK (PICK AND DROP) LEFT TO IVONDWE (PICK AND DROP), RETURN WITH BUHLE BODWA WALK (PICK AND DROP) LEFT TO IVONDWE (PICK AND DROP), RETURN AND WHEN REACHING SANDLWANA DRIVE, LEFT TO ITHENDELE DRIVE (PICK AND DROP), RETURN AND WHEN REACHING SANDLWANA DRIVE, LEFT TO ITHENDELE DRIVE (PICK AND DROP), RETURN AND WHEN REACHING SANDLWANA DRIVE (PICK AND DROP), AND TURN TO SINAMUVA DRIVE (PICK AND DROP), RETURN TO KING DINUZULU DRIVE (PICK AND DROP), LEFT TO XOLANI NGCOBO WALK (PICK AND DROP), RIGHT TO SIQUBUQUBU ROAD (PICK AND DROP), LEFT TO XOLANI NGCOBO WALK (PICK AND DROP), RIGHT TO NKATHAZO ROAD (NEW ROAD- PICK AND DROP), TURN RIGHT THEN IMMEDIATE LEFT TO ITHENDELE DRIVE (PICK UP AND DROP), THEN RIGHT THEN IMMEDIATE LEFT TO ITHENDELE DRIVE (PICK UP AND DROP), TURN RIGHT THEN IMMEDIATE LEFT TO ITHENDELE DRIVE (PICK UP AND DROP), THEN LEFT TO NTUZUMA (NHLUNGWANE) PICK AND DROP, RIGHT TO MZS OFF RAMP ON CURNICK NDLOVU WAY, DROP OFF PASSENGERS RIGHT TO MALANDELA ROAD INTO CROSSROAD TAXI RANK AND RETURN ON THE SAME ROUTE.	
	FROM NTUZUMA TAXI RANK TO IHOBHE ROAD LEFT TO MBALANE ROAD (PICK UP PASSENGERS), LEFT TO IBHUCE DRIVE PICK AND DROP, RIGHT TO INGCEBO DRIVE PICK AND DROP, RIGHT TO MTHELEKISI (PICK AND DROP), RIGHT TO MADAMFANA (PICK AND DROP), RIGHT TO IBHUCE DRIVE (PICK AND DROP), LEFT TO INGCEBO DRIVE (PICK AND DROP), RIGHT TO NDIYAZANA (PICK AND DROP), LEFT TO INGCEBO DRIVE (PICK UP PASSENGERS), RIGHT TO INTSISHO PASS NTUZUMA POLICE STATION LEFT TO UNNAMED ROAD RIGHT TO IBHUCE (PICK UP PASSENGERS) RIGHT TO XAMU (PICK UP), LEFT TO IHOBHE PICK AND DROP PASSENGERS), LEFT TO ITHENDELE DRIVE (PICK AND DROP) AND TURN PACK TO ENCEND CARACE WITH ITHENDELE DRIVE (PICK UP DASSENGERS) LEFT TO INONDWE (PICK	
	BACK TO ENGEN GARAGE WITH ITHENDELE DRIVE (PICK UP PASSENGERS) LEFT TO IVONDWE (PICK AND DROP), RIGHT TO BUHLE BODWA WALK (PICK AND DROP), RETURN WITH BUHLE BODWA WALK (PICK AND DROP) LEFT TO IVONDWE (PICK AND DROP) LEFT TO ITHENDELE DRIVE (PICK AND DROP) LEFT TO BHEKUZULU DRIVE (PICK AND DROP), RETURN AND WHEN REACHING SANDLWANA DRIVE, LEFT TO ITHENDELE DRIVE (PICK AND DROP) PASS NTUZUMA TAXI RANK, LEFT TO KING DINUZULU DRIVE (PICK AND DROP), AND TURN TO SINAMUVA DRIVE (PICK AND DROP), RETURN TO KING DINUZULU DRIVE (PICK AND DROP), LEFT TO XOLANI NGCOBO WALK (PICK AND DROP) RIGHT TO SIQUBUQUBU ROAD (PICK AND DROP), RIGHT TO UNNAMED ROAD (PICK AND DROP), RIGHT TO NKATHAZO ROAD (NEW ROAD- PICK AND DROP), TURN RIGHT THEN IMMEDIATE LEFT TO ITHENDELE DRIVE (PICK UP AND DROP), THEN LEFT TO NTUZUMA ACCESS (NHLUNGWANE) PICK AND DROP, RIGHT TO M25, TO HUNSLET ROAD AND RIGHT TO ABERDINE ROAD, PICK AND DROP AND RETURN TO NTUZUMA ON THE SAME ROUTE.	



transportDepartment:

Transport Province of KwaZulu-Natal GAZETTE LGKZNG23-2017-SEP REGION: ALL

12.4 4. NTUZUMA TO KWAMASHU

	FROM NTUZUMA TAXI RANK TO IHOBHE ROAD LEFT TO MBALANE ROAD (PICK UP PASSENGERS), LEFT TO IBHUCE DRIVE PICK AND DROP, RIGHT TO INGCEBO DRIVE PICK AND DROP, RIGHT TO MTHELEKISI (PICK AND DROP), RIGHT TO MADAMFANA (PICK AND DROP), RIGHT TO IBHUCE DRIVE (PICK AND DROP), LEFT TO INGCEBO DRIVE (PICK AND DROP), RIGHT TO NDIYAZANA (PICK AND DROP), LEFT TO INGCEBO DRIVE (PICK AND DROP), RIGHT TO INTSISHO PASS NTUZUMA POLICE STATION LEFT TO UNNAMED ROAD RIGHT TO IBHUCE (PICK UP PASSENGERS), RIGHT TO INTSISHO PASS NTUZUMA POLICE STATION LEFT TO IHOBHE PICK AND DROP PASSENGERS), LEFT TO ITHENDELE DRIVE (PICK AND DROP) AND TURN BACK TO ENGEN GARAGE WITH ITHENDELE DRIVE (PICK UP PASSENGERS) LEFT TO IVONDWE (PICK AND DROP), RIGHT TO BUHLE BODWA WALK (PICK AND DROP), RETURN WITH BUHLE BODWA WALK (PICK AND DROP), RETURN WITH BUHLE BODWA WALK (PICK AND DROP) LEFT TO ITHENDELE DRIVE (PICK AND DROP) LEFT TO BHEKUZULU DRIVE (PICK AND DROP), RETURN AND WHEN REACHING SANDLWANA DRIVE, LEFT TO ITHENDELE DRIVE (PICK AND DROP), RETURN AND WHEN REACHING SANDLWANA DRIVE, LEFT TO ITHENDELE DRIVE (PICK AND DROP), AND TURN BACK TO SINAMUVA DRIVE (PICK AND DROP), RETURN TO KING DINUZULU DRIVE (PICK AND DROP), LEFT TO XOLANI NGCOBO WALK (PICK AND DROP), RIGHT TO SIQUBUQUBU ROAD (PICK AND DROP), RIGHT TO UNNAMED ROAD (PICK AND DROP), RIGHT TO INAATAZO ROAD (NEW ROAD-PICK AND DROP), TURN RIGHT THEN IMMEDIATE LEFT TO ITHENDELE DRIVE (PICK AND DROP), RIGHT TO INTAUNA ACCESS (NHLUNGWANE) PICK AND DROP, INTO ITHENDELE DRIVE , JOIN LINDA ROAD (NO PICKING UP AND DROPPING OF PASSENGERS) RIGHT TO BHEJANE ROAD (NO PICKING AND DROPING) LEFT TO LINDA NZAMA ROAD , INTO KWAMASHU TAXI RANK AND RETURN TO NTUZUMA ON THE SAME ROUTE.
12.5	5. NTUZUMA TO UMHLANGA ROCKS FROM NTUZUMA TAXI RANK TO IHOBHE ROAD LEFT TO MBALANE ROAD (PICK UP PASSENGERS), LEFT TO IBHUCE DRIVE PICK AND DROP, RIGHT TO INGCEBO DRIVE PICK AND DROP, RIGHT TO MTHELEKISI (PICK AND DROP), RIGHT TO MADAMFANA (PICK AND DROP), RIGHT TO IBHUCE DRIVE (PICK AND DROP), LEFT TO INGCEBO DRIVE (PICK AND DROP), RIGHT TO NDIYAZANA (PICK AND DROP), LEFT TO INGCEBO DRIVE (PICK UP PASSENGERS), RIGHT TO INTSISHO PASS NTUZUMA POLICE STATION LEFT TO UNNAMED ROAD RIGHT TO IBHUCE (PICK UP PASSENGERS) RIGHT TO XAMU (PICK UP), LEFT TO IHOBHE PICK AND DROP PASSENGERS), LEFT TO ITHENDELE DRIVE (PICK AND DROP) AND TURN TO ENGEN GARAGE WITH ITHENDELE DRIVE (PICK UP PASSENGERS) LEFT TO IVONDWE (PICK AND DROP), RIGHT TO BUHLE BODWA WALK (PICK AND DROP), RETURN WITH BUHLE BODWA WALK (PICK AND DROP) LEFT TO IVONDWE (PICK AND DROP), LEFT TO ITHENDELE DRIVE (PICK AND DROP) LEFT TO BHEKUZULU DRIVE (PICK AND DROP), RETURN AND WHEN REACHING SANDLWANA DRIVE, LEFT TO ITHENDELE DRIVE (PICK AND DROP), RETURN AND WHEN REACHING SANDLWANA DRIVE, LEFT TO ITHENDELE DRIVE (PICK AND DROP), RETURN AND WHEN REACHING SANDLWANA DRIVE, LEFT TO ITHENDELE DRIVE (PICK AND DROP), RETURN AND WHEN REACHING SANDLWANA DRIVE, LEFT TO SIQUBUQUBU ROAD (PICK AND DROP), RETT TO XINAMUVA DRIVE (PICK AND DROP), RIGHT TO SIQUBUQUBU ROAD (PICK AND DROP), RIGHT TO UNNAMED ROAD (PICK AND DROP) RIGHT TO SIQUBUQUBU ROAD (PICK AND DROP), RIGHT TO UNNAMED ROAD (PICK AND DROP), RIGHT TO SIQUBUQUBU ROAD (PICK AND DROP), RIGHT TO UNNAMED ROAD (PICK AND DROP), RIGHT TO NKATHAZO ROAD (NEW ROAD-PICK AND DROP), TURN RIGHT THEN IMMEDIATE LEFT TO ITHENDELE DRIVE (PICK UP AND DROP), THEN LEFT TO NTUZUMA ACCESS (NHLUNGWANE) PICK AND DROP, RIGHT TO M25 , LEFT TO N2 , LEFT TO M41, RIGHT WITH M41 AND OFF RAMP TO M12, LEFT WITH M12 , INTO TRAFFIC CIRCLE ,RIGHT TO UMHLANGA ROCKS DRIVE LEFT TO TANAGER WAY INTO UMHLANGA TAXI RANK AND RETURN TO NTUZUMA ON THE SAME ROUTE. RETURN 2 FROM UMHLANGA TAXI RANK RIGHT TO CHATWEL , RIGHT TO UMHLANGA ROCK
	LIGHTHOUSE STREET , LEFT TO M12 , RIGHT TO M41 , INTO N2 , OFF RAMP, RIGHT TO M25.



Province of KwaZulu-Natal

Transport

GAZETTE LGKZNG23-2017-SEP REGION: ALL

12.6 5. NTUZUMA TO VERULAM

	FROM NTUZUMA TAXI RANK TO IHOBHE ROAD LEFT TO MBALANE ROAD (PICK UP PASSENGERS), LEFT TO IBHUCE DRIVE PICK AND DROP, RIGHT TO INGCEBO DRIVE PICK AND DROP, RIGHT TO MTHELEKISI (PICK AND DROP), RIGHT TO MADAMFANA (PICK AND DROP), RIGHT TO IBHUCE DRIVE (PICK AND DROP), LEFT TO INGCEBO DRIVE (PICK ANDDROP), RIGHT TO NDIYAZANA (PICK AND DROP), LEFT TO INGCEBO DRIVE (PICK ANDDROP), RIGHT TO INTSISHO PASS NTUZUMA POLICE STATION LEFT TO UNNAMED ROAD RIGHT TO IBHUCE (PICK UP PASSENGERS), RIGHT TO INTSISHO PASS NTUZUMA POLICE STATION LEFT TO UNNAMED ROAD RIGHT TO IBHUCE (PICK UP PASSENGERS) RIGHT TO XAMU (PICK UP), LEFT TO IHOBHE PICK AND DROP PASSENGERS), LEFT TO ITHENDELE DRIVE (PICK AND DROP) AND TURN BACK TO ENGEN GARAGE WITH ITHENDELE DRIVE (PICK UP PASSENGERS) LEFT TO IVONDWE (PICK AND DROP), RIGHT TO BUHLE BODWA WALK (PICK AND DROP), RIGHT TO BUHLE BODWA WALK (PICK AND DROP), RIGHT TO BUHLE BODWA WALK (PICK AND DROP), RETURN WITH BUHLE BODWA WALK (PICK AND DROP), RETURN AND WHEN REACHING SANDLWANA DRIVE, LEFT TO ITHENDELE DRIVE (PICK AND DROP), RETURN AND WHEN REACHING SANDLWANA DRIVE, LEFT TO ITHENDELE DRIVE (PICK AND DROP), RETURN AND WHEN REACHING SANDLWANA DRIVE, LEFT TO ITHENDELE DRIVE (PICK AND DROP), RETURN AND WHEN REACHING SANDLWANA DRIVE, LEFT TO ITHENDELE DRIVE (PICK AND DROP), RETURN AND WHEN REACHING SANDLWANA DRIVE, LEFT TO ITHENDELE DRIVE (PICK AND DROP), RETURN AND WHEN REACHING SANDLWANA DRIVE, LEFT TO ITHENDELE DRIVE (PICK AND DROP), RIGHT TO SINAMUVA DRIVE (PICK AND DROP), RIGHT TO SIQUBUQUBU ROAD (PICK AND DROP), RIGHT TO UNNAMED ROAD (PICK AND DROP), RIGHT TO SIQUBUQUBU ROAD (PICK AND DROP), RIGHT TO NTUZUMA ACCESS (NHLUNGWANE) PICK AND DROP, RIGHT TO INTESIAND ACCESS (NHLUNGWANE) PICK AND DROP, RIGHT TO M25 OFF RAMP AND TURN TO R102 (MT. EDGE COME) PASS OTTAWA (DROP OFF ONLY), LEFT TO M27 INTO IRELAND STREET TO IRELAND STREET TAXI RANK AND RETURN ON THE SAME ROUTE.
12.7	7. NTUZUMA TO PINETOWN FROM NTUZUMA TAXI RANK TO IHOBHE ROAD LEFT TO MBALANE ROAD (PICK UP PASSENGERS), LEFT TO IBHUCE DRIVE PICK AND DROP, RIGHT TO INGCEBO DRIVE PICK AND DROP, RIGHT TO MTHELEKISI (PICK AND DROP), RIGHT TO MADAMFANA (PICK AND DROP), RIGHT TO IBHUCE DRIVE (PICK AND DROP), LEFT TO INGCEBO DRIVE (PICK AND DROP), RIGHT TO NDIYAZANA (PICK AND DROP), LEFT TO INGCEBO DRIVE (PICK UP PASSENGERS), RIGHT TO INTSISHO PASS NTUZUMA POLICE STATION LEFT TO UNNAMED ROAD RIGHT TO IBHUCE (PICK UP PASSENGERS) RIGHT TO XAMU (PICK UP), LEFT TO IHOBHE (PICK AND DROP PASSENGERS), LEFT TO ITHENDELE DRIVE (PICK AND DROP) AND TURN TO ENGEN GARAGE WITH ITHENDELE DRIVE (PICK UP PASSENGERS) LEFT TO IVONDWE (PICK AND DROP), RIGHT TO BUHLE BODWA WALK (PICK AND DROP), RETURN WITH BUHLE BODWA WALK (PICK AND DROP) LEFT TO IVONDWE (PICK AND DROP), RETURN WITH BUHLE BODWA WALK (PICK AND DROP) LEFT TO IVONDWE (PICK AND DROP), RETURN WITH BUHLE BODWA WALK (PICK AND DROP) LEFT TO IVONDWE (PICK AND DROP), RETURN AND WHEN REACHING SANDLWANA DRIVE, LEFT TO ITHENDELE DRIVE (PICK AND DROP), PASS NTUZUMA TAXI RANK, LEFT TO KING DINUZULU DRIVE (PICK AND DROP), AND TURN TO SINAMUVA DRIVE (PICK AND DROP), RETURN TO KING DINUZULU DRIVE (PICK AND DROP), RIGHT TO UNNAMED ROAD (PICK AND DROP), RIGHT TO NKATHAZO ROAD (NEW ROAD-PICK AND DROP), RIGHT THEN IMMEDIATE LEFT TO ITHENDELE DRIVE (PICK UP AND DROP), RIGHT TO HINA RIGHT THEN IMMEDIATE LEFT TO ITHENDELE DRIVE (PICK UP AND DROP), RIGHT TO HILL STREET , INTO HILL STREET TAXI RANK AND RETURN ON THE SAME ROUTE. RETURN FROM HILL STREET TAXI RANK , LEFT TO MOODIE STREET, RIGHT TO JOSIAH GUMEDE STREET, LEFT TO BERMS ROAD, RIGHT TO ITHENDELE DRIVE , PICK AND DROP PASS NKATHAZO ROAD, PICK AND DROP AROUND NTUZUMA UNITS UNTLL REACHING NTUZUMA TAXI RANK.

		transport Department: Transport Province of KwaZulu-Natal		GAZETTE LGKZNG23-2017-SEP REGION: ALL
1)	Application	Number: APP0083337	2)	Gazette Number: LGKZNG23-2017-SEP
3)	ID NO. 69012	L MSIMANGA 285351089 : NTUZUMA TAXI ASSOCIATION	4)	Applicant Address: G 607 MTATHELI RD NTUZUMA KWAZULU NATAL 4359
5)		e nce Holder: NOT APPLICABLE APPLICABLE	6)	Existing Licence Holder Address: NOT APPLICABLE
7)	Type of appl	ication: ADD AUTHORISATIONS/ROUTES	8)	Operating Licence Number: LGKZN1403000340
9)	Vehicle Type	e: MINIBUS	10)	1 X 12 (SEATED) + 0 (STANDING)
11)	Region: GRE	EATER NORTH		
12.1	1. NTUZU	MA TO DURBAN		
	LEFT TO MTHELEH (PICK AN DROP), L POLICE S XAMU (PI AND DRC LEFT TO WITH BU ITHENDE WHEN RE TAXI RAN (PICK AN WALK (PI PICK AN IMMEDIA	D DROP), LEFT TO INGCEBO DRIVE (PICK / EFT TO INGCEBO DRIVE (PICK UP PASSEN STATION LEFT TO UNNAMED ROAD RIGHT CK UP), LEFT TO LHOBHE PICK AND DROF OP) AND TURN BACK TO ENGEN GARAGE V IVONDWE (PICK AND DROP), RIGHT TO BU HLE BODWA WALK (PICK AND DROP) LEFT LE DRIVE (PICKAND DROP) LEFT TO BHEK EACHING SANDLWANA DRIVE, LEFT TO ITH IK, LEFT TO KING DINUZULU DRIVE (PICK / D DROP), RETURN TO KING DINUZULU DRIVE	o Ing ana (I and d igers to lb p pas vith i hle e to iv uzul iende and d ve (P oad (CEBO DRIVE PICK AND DROP, RIGHT TO PICK AND DROP), RIGHT TO LBHUCE DRIVE PROP), RIGHT TO NDIYAZANA (PICK AND S), RIGHT TO INTSISHO PASS NTUZUMA HUCE (PICK UP PASSENGERS) RIGHT TO SENGERS), LEFT TO ITHENDELE DRIVE (PICK THENDELE DRIVE (PICK UP PASSENGERS) BODWA WALK (PICK AND DROP), RETURN ONDWE (PICK AND DROP), RETURN U DRIVE (PICK AND DROP), RETURN AND ELE DRIVE (PICK AND DROP) PASS NTUZUMA ROP), AND TURN BACK TO SINAMUVA DRIVE ICK AND DROP), LEFT TO XOLANI NGCOBO PICK AND DROP), RIGHT TO UNNAMED ROAD (AD- PICK AND DROP) TURN RIGHT THEN
	FROM NT (M21), IN TAXI RAN ALTERNA	TO SEA COW LAKÈ, RIGHT TO NORTH COA IK AND RETURN TO NTUZUMA ON THE SAN ATIVE TWO	ST ROME RO	
	LEFT TO			, LEFT TO INANDA ROAD (M21) OFF RAMP AND ENARY ROAD TAXI RANK AND RETURN TO
	ALTERNA	TIVE THREE		
	INTO ALI			O N2, LEFT TO N3 INTO OLD DUTCH ROAD, OCCED TO SOLDIERS WAY TAXI RANK AND
	ALTERNA	TIVE FOUR		
	ROAD, TO TERRACI	D UMNGENI LEFT TO ARGYLE ROAD, RIGH	t to e Drdin	5, RIGHT TO N2, RIGHT TO NORTH COAST BRICKFIELD, INTO POINT ROAD, RIGHT TO BAY ANCE ROAD, LEFT TO SOLDIERS WAY, RIGHT EED TO SOLDI

ALSO ALLE SALE

Province of KwaZulu-Natal

GAZETTE LGKZNG23-2017-SEP REGION: ALL

12.2 2. NTUZUMA TO CROSSROAD

Transport

FROM NTUZUMA TAXI RANK TO LHOBHE ROAD LEFT TO MBALANE ROAD (PICK UP PASSENGERS), LEFT TO IBHUCE DRIVE PICK AND DROP, RIGHT TO INGCEBO DRIVE PICK AND DROP, RIGHT TO MTHELEKISI (PICK AND DROP), RIGHT TO MADAMFANA (PICK AND DROP), RIGHT TO IBHUCE DRIVE (PICK AND DROP), LEFT TO INGCEBO DRIVE (PICK AND DROP), RIGHT TO NDIYAZANA (PICK AND DROP), LEFT TO INGCEBO DRIVE (PICK UP PASSENGERS), RIGHT TO INTSISHO PASS NTUZUMA POLICE STATION LEFT TO UNNAMED ROAD RIGHT TO IBHUCE (PICK UP PASSENGERS) RIGHT TO XAMU (PICK UP), LEFT TO LHOBHE PICK AND DROP PASSENGERS), LEFT TO ITHENDELE DRIVE(PICK AND DROP) AND TURN BACK TO ENGEN GARAGE WITH ITHENDELE DRIVE (PICK UP PASSENGERS) LEFT TO IVONDWE (PICK AND DROP), RIGHT TO BUHLE BODWA WALK (PICK AND DROP), RETURN WITH BUHLE BODWA WALK (PICK AND DROP) LEFT TO IVONDWE (PICK AND DROP), RETURN AND WHEN REACHING SANDLWANA DRIVE, LEFT TO ITHENDELE DRIVE (PICK AND DROP), RETURN AND WHEN REACHING SANDLWANA DRIVE, LEFT TO ITHENDELE DRIVE (PICK AND DROP), RETURN AND WHEN REACHING SANDLWANA DRIVE, LEFT TO ITHENDELE DRIVE (PICK AND DROP), RETURN AND WHEN REACHING DINUZULU DRIVE (PICK AND DROP), AND TURN TO SINAMUVA DRIVE (PICK AND DROP), RETURN TO KING DINUZULU DRIVE (PICK AND DROP), ND TURN TO SINAMUVA DRIVE (PICK AND DROP), RIGHT TO SIQUBUQUBU ROAD (PICK AND DROP), RIGHT TO UNNAMED ROAD (PICK AND DROP), RIGHT TO NKATHAZO ROAD (NEW ROAD- PICK AND DROP), TURN RIGHT THEN IMMEDIATE LEFT TO ITHENDELE DRIVE (PICK UP AND DROP), THEN LEFT TO NTUZUMA (NHLUNGWANE) PICK AND DROP, RIGHT TO M25 OFF RAMP ON CURNICK NDLOVU WAY, DROP OFF PASSENGERS RIGHT TO MALANDELA ROAD INTO CROSSROAD TAXI RANK AND RETURN ON THE SAME ROUTE.
FROM NTUZUMA TAXI RANK TO IHOBHE ROAD LEFT TO MBALANE ROAD (PICK UP PASSENGERS), LEFT TO IBHUCE DRIVE PICK AND DROP, RIGHT TO INGCEBO DRIVE PICK AND DROP, RIGHT TO MTHELEKISI (PICK AND DROP), RIGHT TO MADAMFANA (PICK AND DROP), RIGHT TO IBHUCE DRIVE (PICK AND DROP), LEFT TO INGCEBO DRIVE (PICK AND DROP), RIGHT TO NDIYAZANA (PICK AND DROP), LEFT TO INGCEBO DRIVE (PICK UP PASSENGERS), RIGHT TO INTSISHO PASS NTUZUMA POLICE STATION LEFT TO UNNAMED ROAD RIGHT TO IBHUCE (PICK UP PASSENGERS) RIGHT TO XAMU (PICK UP), LEFT TO IHOBHE PICK AND DROP PASSENGERS), LEFT TO ITHENDELE DRIVE (PICK AND DROP) AND TURN BACK TO ENGEN GARAGE WITH ITHENDELE DRIVE (PICK UP PASSENGERS) LEFT TO IVONDWE (PICK AND DROP), RIGHT TO BUHLE BODWA WALK (PICK AND DROP), RETURN WITH BUHLE BODWA WALK (PICK AND DROP) LEFT TO IVONDWE (PICK AND DROP) LEFT TO ITHENDELE DRIVE (PICK AND DROP) LEFT TO BHEKUZULU DRIVE (PICK AND DROP), RETURN AND WHEN REACHING SANDLWANA DRIVE, LEFT TO ITHENDELE DRIVE (PICK AND DROP) PASS NTUZUMA TAXI RANK, LEFT TO KING DINUZULU DRIVE (PICK AND DROP), AND TURN TO SINAMUVA DRIVE (PICK AND DROP), RETURN TO KING DINUZULU DRIVE (PICK AND DROP), LEFT TO XOLANI NGCOBO WALK (PICK AND DROP) RIGHT TO SIQUBUQUBU ROAD (PICK AND DROP), RIGHT TO UNNAMED ROAD (PICK AND DROP), RIGHT TO
NKATHAZO ROAD (PICK AND DROP), RIGHT TO UNNAMED ROAD (PICK AND DROP), RIGHT TO NKATHAZO ROAD (NEW ROAD- PICK AND DROP), TURN RIGHT THEN IMMEDIATE LEFT TO ITHENDELE DRIVE (PICK UP AND DROP),THEN LEFT TO NTUZUMA ACCESS (NHLUNGWANE) PICK AND DROP, RIGHT TO M25 ,TO HUNSLET ROAD AND RIGHT TO ABERDINE ROAD , PICK AND DROP AND RETURN TO NTUZUMA ON THE SAME ROUTE.

GAZETTE

REGION: ALL

LGKZNG23-2017-SEP



transport
Department:

Transport Province of KwaZulu-Natal

12.4 4. NTUZUMA TO KWAMASHU

	FROM NTUZUMA TAXI RANK TO IHOBHE ROAD LEFT TO MBALANE ROAD (PICK UP PASSENGERS), LEFT TO IBHUCE DRIVE PICK AND DROP, RIGHT TO INGCEBO DRIVE PICK AND DROP, RIGHT TO MTHELEKISI (PICK AND DROP), RIGHT TO MADAMFANA (PICK AND DROP), RIGHT TO IBHUCE DRIVE (PICK AND DROP), LEFT TO INGCEBO DRIVE (PICK AND DROP), RIGHT TO NDIYAZANA (PICK AND DROP), LEFT TO INGCEBO DRIVE (PICK AND DROP), RIGHT TO INTSISHO PASS NTUZUMA POLICE STATION LEFT TO UNNAMED ROAD RIGHT TO IBHUCE (PICK UP PASSENGERS), RIGHT TO INTSISHO PASS NTUZUMA POLICE STATION LEFT TO IHOBHE PICK AND DROP PASSENGERS, LEFT TO ITHENDELE DRIVE (PICK AND DROP) AND TURN BACK TO ENGEN GARAGE WITH ITHENDELE DRIVE (PICK UP PASSENGERS) RIGHT TO XAMU (PICK AND DROP) AND TURN BACK TO ENGEN GARAGE WITH ITHENDELE DRIVE (PICK AND DROP), RETURN WITH BUHLE BODWA WALK (PICK AND DROP), RIGHT TO IVONDWE (PICK AND DROP) LEFT TO IVONDWE (PICK AND DROP), RETURN WITH BUHLE BODWA WALK (PICK AND DROP) LEFT TO IVONDWE (PICK AND DROP), RETURN WITH BUHLE BODWA WALK (PICK AND DROP), LEFT TO ITHENDELE DRIVE (PICK AND DROP) LEFT TO TO BHEKUZULU DRIVE (PICK AND DROP), RETURN AND WHEN REACHING SANDLWANA DRIVE, LEFT TO BHEKUZULU DRIVE (PICK AND DROP), RETURN AND WHEN REACHING SANDLWANA DRIVE, LEFT TO ITHENDELE DRIVE (PICK AND DROP), LEFT TO XOLANI NGCOBO WALK (PICK AND DROP) RIGHT TO SIQUBUQUBU ROAD (PICK AND DROP), RIGHT TO UNNAMED ROAD (PICK AND DROP), RIGHT TO NKATHAZO ROAD (PICK AND DROP), RIGHT TO NTUZUMA ACCESS (NHLUNGWANE) PICK AND DROP, INTO ITHENDELE DRIVE (PICK AND DROP), THEN LEFT TO NTUZUMA ACCESS (NHLUNGWANE) PICK AND DROP, INTO ITHENDELE DRIVE , JOIN LINDA ROAD (NO PICKING UP AND DROPPING OF PASSENGERS) RIGHT TO BHEJANE ROAD (NO PICKING AND DROPPING) LEFT TO LINDA NZAMA ROAD , INTO KWAMASHU TAXI RANK AND RETURN TO NTUZUMA ON THE SAME ROUTE.
12.5	5. NTUZUMA TO UMHLANGA ROCKS FROM NTUZUMA TAXI RANK TO IHOBHE ROAD LEFT TO MBALANE ROAD (PICK UP PASSENGERS), LEFT TO IBHUCE DRIVE PICK AND DROP, RIGHT TO INGCEBO DRIVE PICK AND DROP, RIGHT TO MTHELEKISI (PICK AND DROP), RIGHT TO MADAMFANA (PICK AND DROP), RIGHT TO IBHUCE DRIVE (PICK AND DROP), LEFT TO INGCEBO DRIVE (PICK AND DROP), RIGHT TO NDIYAZANA (PICK AND DROP), LEFT TO INGCEBO DRIVE (PICK UP PASSENGERS), RIGHT TO INTSISHO PASS NTUZUMA POLICE STATION LEFT TO UNNAMED ROAD RIGHT TO IBHUCE (PICK UP PASSENGERS) RIGHT TO XAMU (PICK UP), LEFT TO IHOBHE PICK AND DROP PASSENGERS), LEFT TO ITHENDELE DRIVE (PICK AND DROP) AND TURN TO ENGEN GARAGE WITH ITHENDELE DRIVE (PICK UP PASSENGERS) LEFT TO IVONDWE (PICK AND DROP), RIGHT TO BUHLE BODWA WALK (PICK AND DROP), RETURN WITH BUHLE BODWA WALK (PICK AND DROP) LEFT TO IVONDWE (PICK AND DROP), LEFT TO ITHENDELE DRIVE (PICK AND DROP) LEFT TO BHEKUZULU DRIVE (PICK AND DROP), RETURN AND WHEN REACHING SANDLWANA DRIVE, LEFT TO ITHENDELE DRIVE (PICK AND DROP), RETURN AND WHEN REACHING SANDLWANA DRIVE, LEFT TO ITHENDELE DRIVE (PICK AND DROP), PASS NTUZUMA TAXI RANK, LEFT TO KING DINUZULU DRIVE (PICK AND DROP), AND TURN BACK TO SINAMUVA DRIVE (PICK AND DROP), RETURN TO KING DINUZULU DRIVE (PICK AND DROP), RIGHT TO UNNAMED ROAD (PICK AND DROP) RIGHT TO SIQUBUQUBU ROAD (PICK AND DROP), RIGHT TO UNNAMED ROAD (PICK AND DROP), RIGHT TO NKATHAZO ROAD (NEW ROAD- PICK AND DROP), TURN RIGHT THEN IMMEDIATE LEFT TO ITHENDELE DRIVE (PICK UP AND DROP), THEN LEFT TO NTUZUMA ACCESS (NHLUNGWANE) PICK AND DROP, RIGHT TO M25, LEFT TO N41, RIGHT WITH M41 AND OFF RAMP TO M12, LEFT WITH M12, INTO TRAFFIC CIRCLE, RIGHT TO UMHLANGA ROCKS DRIVE LEFT TO TANAGER WAY INTO UMHLANGA TAXI RANK AND RETURN TO NTUZUMA ON THE SAME ROUTE.
	RETURN 2 FROM UMHLANGA TAXI RANK RIGHT TO CHATWEL, RIGHT TO UMHLANGA ROCKS DRIVE, BECOMES
	LIGHTHOUSE STREET , LEFT TO M12 , RIGHT TO M41 , INTO N2 , OFF RAMP, RIGHT TO M25.



transport Department:

Province of KwaZulu-Natal

Transport

GAZETTE LGKZNG23-2017-SEP REGION: ALL

12.6	5. NTUZUMA TO VERULAM
	FROM NTUZUMA TAXI RANK TO IHOBHE ROAD LEFT TO MBALANE ROAD (PICK UP PASSENGERS), LEFT TO IBHUCE DRIVE PICK AND DROP, RIGHT TO INGCEBO DRIVE PICK AND DROP, RIGHT TO MTHELEKISI (PICK AND DROP), RIGHT TO MADAMFANA (PICK AND DROP), RIGHT TO IBHUCE DRIVE (PICK AND DROP), LEFT TO INGCEBO DRIVE (PICK ANDDROP), RIGHT TO NDIYAZANA (PICK AND DROP), LEFT TO INGCEBO DRIVE (PICK UP PASSENGERS), RIGHT TO INTSISHO PASS NTUZUMA POLICE STATION LEFT TO UNNAMED ROAD RIGHT TO IBHUCE (PICK UP PASSENGERS) RIGHT TO XAMU (PICK UP), LEFT TO IHOBHE PICK AND DROP PASSENGERS), LEFT TO ITHENDELE DRIVE (PICK AND DROP) AND TURN BACK TO ENGEN GARAGE WITH ITHENDELE DRIVE (PICK UP PASSENGERS) LEFT TO IVONDWE (PICK AND DROP), RIGHT TO BUHLE BODWA WALK (PICK AND DROP), RETURN WITH BUHLE BODWA WALK (PICK AND DROP) LEFT TO IVONDWE (PICK AND DROP) LEFT TO ITHENDELE DRIVE (PICK AND DROP) LEFT TO BHEKUZULU DRIVE (PICK AND DROP), RETURN AND WHEN REACHING SANDLWANA DRIVE, LEFT TO ITHENDELE DRIVE (PICK AND DROP), RETURN AND WHEN REACHING SANDLWANA DRIVE, LEFT TO ITHENDELE DRIVE (PICK AND DROP) PASS NTUZURNATAXI RANK, LEFT TO KING DINUZULU DRIVE (PICK AND DROP), AND TURN TO SINAMUVA DRIVE (PICK AND DROP), RETURN TO KING DINUZULU DRIVE (PICK AND DROP), RIGHT TO UNNAMED ROAD (PICK AND DROP), RIGHT TO SIQUBUQUBU ROAD (PICK AND DROP), RIGHT TO UNNAMED ROAD (PICK AND DROP), RIGHT TO NKATHAZO ROAD (NEW ROAD-PICK ANDDROP), TURN RIGHT THEN IMMEDIATE LEFT TO ITHENDELE DRIVE (PICK UP AND DROP), THEN LEFT TO NTUZUMA ACCESS (NHLUNGWANE) PICK AND DROP, RIGHT TO M25 OFF RAMP AND TURN TO R102 (MT. EDGE COME) PASS OTTAWA (DROP OFF ONLY) , LEFT TO M27 INTO IRELAND STREET TO IRELAND STREET TAXI RANK AND RETURN ON THE SAME ROUTE.
12.7	7. NTUZUMA TO PINETOWN
	FROM NTUZUMA TAXI RANK TO IHOBHE ROAD LEFT TO MBALANE ROAD (PICK UP PASSENGERS), LEFT TO IBHUCE DRIVE PICK AND DROP, RIGHT TO MADAMFANA (PICK AND DROP), RIGHT TO IBHUCE DRIVE (PICK AND DROP), RIGHT TO IBHUCE DRIVE (PICK AND DROP), RIGHT TO IBHUCE DRIVE (PICK AND DROP), LEFT TO INGCEBO DRIVE (PICK AND DROP), RIGHT TO IDYAZANA (PICK AND DROP), LEFT TO INGCEBO DRIVE (PICK UP PASSENGERS), RIGHT TO INTSISHO PASS NTUZUMA POLICE STATION LEFT TO UNNAMED ROAD RIGHT TO IBHUCE (PICK UP PASSENGERS), RIGHT TO XAMU (PICK UP), LEFT TO IHOBHE (PICK AND DROP PASSENGERS), LEFT TO ITHENDELE DRIVE (PICK AND DROP) AND TURN TO ENGEN GARAGE WITH ITHENDELE DRIVE (PICK UP PASSENGERS)) LEFT TO ITHENDELE DRIVE (PICK AND DROP) AND TURN TO ENGEN GARAGE WITH ITHENDELE DRIVE (PICK AND DROP), RETURN WITH BUHLE BODWA WALK (PICK AND DROP), RIGHT TO BUHLE BODWA WALK (PICK AND DROP), RETURN WITH BUHLE BODWA WALK (PICK AND DROP), RIGHT TO INONDWE (PICK AND DROP) LEFT TO ITHENDELE DRIVE (PICK AND DROP) LEFT TO THENDELE DRIVE (PICK AND DROP), LEFT TO NTUZUMA TAXI RANK, LEFT TO KING DINUZULU DRIVE (PICK AND DROP), RETURN AND WHEN REACHING SANDLWANA DRIVE, LEFT TO TO INNAMED ROAD (PICK AND DROP), RIGHT TO SINAMUVA DRIVE (PICK AND DROP), RETURN TO KING DINUZULU DRIVE (PICK AND DROP), LEFT TO NUXUMA ACCESS (NHLUNGWANE) PICK AND DROP, RIGHT TO NAS, RIGHT TO N2, OFF RAMP TO M19, INTO ST. JOHNS AVENUE RIGHT TO JOSIAH GUMEDE STREET, LEFT TO MOODIE STREET, RIGHT TO HILL STREET TAXI RANK , LEFT TO NTUZUMA ACCESS, PICK AND DROP PASS NKATHAZO ROAD, PICK AND DROP, RIGHT TO ITHENDELE DRIVE (PICK AND ACCESS, PICK AND DROP, RIGHT TO NTUZUMA ACCESS, PICK AND DROP, RIGHT TO ITHENDELE DRIVE (PICK AND DROP PASS NKATHAZ

			transport Department: Transport Province of KwaZulu-Natal		GAZETTE LGKZNG23-2017-SEP REGION: ALL
1)	Ар	plication N	lumber: APP0091049	2)	Gazette Number: LGKZNG23-2017-SEP
3)	ID	NO. 59030	G NDLOVU 65814089 NOT AVAILABLE	4)	Applicant Address: 644 SIHONQANE ROAD KWA XIMBA CATO RIGDE KWAZULU NATAL 3680
5)			nce Holder: NOT APPLICABLE APPLICABLE	6)	Existing Licence Holder Address: NOT APPLICABLE
7)	Ту	pe of appli	cation: NEW OPERATING LICENCE	8)	Operating Licence Number: NOTAVAILABLE
9)	Ve	hicle Type	: OTHER	10)	1 X 0 (SEATED)
11)	Re	gion: UMG	SUNGUNDLOVU		
12.1		FROM HO KIDS AND TO NTUKI TO MZOM	PROCEED TO SIHONQANE ROAD AT BER JSO ALONG THE VERY SAME ROAD AND F	EA AF PICK L	RN RIGHT TO MAKATI ROAD AND PICK UP 7 REA TO PICK UP 5 MORE KIDS AND PROCEED IP 4 MORE KIDS AND PROCEED, TURN RIGHT P OFF SCHOLARS. FROM SCHOOL TURN LEFT

		transport Department: Transport Province of KwaZulu-Natal			GAZETTE LGKZNG23-2017-SEP REGION: ALL
1)	Application I	Number: APP0091308	2)	Gazette Number: LG	KZNG23-2017-SEP
3)	Applicant: C ID NO. 54050 Association:		4)	Applicant Address: PO BOX 20734 REDHILL, DURBAN KWA ZULU NATAL 4051	
5)	Existing Lice ID NO. 51121	ence Holder: J GUBEVU 25685089	6)	Existing Licence Hol 1158 DUNBER RD 21 STREET WARD 29 DURBAN, KWA ZULU KWA-ZULU NATAL 4031	9, CATOR MANOR
7)	Type of appli OPERATING	ication: DECEASED TRANSFER AND NEW LICENCE	8)	Operating Licence N	umber: LKNKZN015098
9)	Vehicle Type	: MINIBUS TAXI	10)	1 X 9-16 (SEATED) +	0 (STANDING)
11)	Region: DUR	RBAN CENTRAL			
12.1	 Route 2 Inward Journey- From Rank No. 70 (Durbar Road) Cato Manor to Durban (Victoria Street Taxi Stop) From Rank No.70 on Durbar Road, along Dunbar Road, right into Wiggins Road, left into Bellair Road,right into Jan Smuts Highway, left into Brickfield Road, left into Randles Road, left into an onramp to the Western Freeway (N3), Eastbound,along the N3,left into anoff-ramp t Berea Road North, roght into Botanic Gardens Road,left into bit berea Road South, into Berea Road, into West Street left into Field Street left intoQueens Street right into Victoria Streeet to the end of point on Victoria Street opposite Soldiers'Way bus Rank. 2.1 Alternative - Route From Rank No.70 on Dunbar Road along Dunbar Road,left into Booth Roadinto Francois road,left into Umbilo Road [right into Berea Road into West Street OR into Gale Street, right into Moore Road, left into Warwick Avenue { along Warwick Avenue, left into Canongate Road and proceed to Canongate South Taxi Rank}OR {right into West Street}]- left into field street Street, left into Queen Street, right into Victoria Street to the end point on Victoria Street, right into Victoria Street to the end point on Victoria Street, right into Victoria Street to the end point on Victoria Street, right into Victoria Street to the end point on Victoria Street, right into Victoria Street to the end point on Victoria Street opposite Soldiers Way Bus Rank. 				



Department: Transport **Province of KwaZulu-Natal** GAZETTE LGKZNG23-2017-SEP REGION: ALL

12.2 Route 1 Ensimbini (Putney Place) to Durban (Victoria Street Taxi Stop)

12.2	From the starting regime at the intersection of Nukion August and Dutney Disce (Staffard Crossent clans Nukion	
	From the starting point at the intersection of Nubian Avenue and Putney Place/Stafford Crescent, along Nubian Avenue, left into Borough Road, left into Dunbar Road, right into Wiggins Road, left into Bellair Road, right into	
	Jan Smuths Highway left into Brickfield Road, left into Randles Road, left into an on-ramp to the Western Freeway	,
	(N3)Eastbound, along the N3, left into an off-ramp to Bera Road North, right into Botanic Gardens Road, left into	
	Berea Road South, into Berea Road into West Street, left into Field Street, left into Queens Street, right into	
	Victoria Street to the end point of Victoria Street opposite Soldier's Way Bus Rank. ALTERNATIVE From the	
	starting point at the intersection of Nubian Avenue and Putney Place/Stafford Crescent, along Nubian Avenue.	
	right into Borough Road, right into Dunbar Road, left into Booth Road, into Francois Road, left into Umbilo Road	
	(Right into Berea Road into West Street or into Gale Street, right into Moore Road, left into Warwick Avenue	
	along Warwick Avenue, left into Canonage Road and proceed to Canongate South Taxi Rank} or Right into West	
	Street} left into Field Street, left into Queen Street, right into Victoria Street to the end point on Victoria Street	
	opposite Soldier's Way Bus Rank. INWARD JOURNEY - FROM ENSIMBINI (PUTNEY PLACE) TO DURBAN	
	(CANONGATE SOUTH TAXI RANK)From the starting point at the intersection of Nubian Avenue and Putney	
	Place/stafford Crescent, along Nubian Avenue, left into Borough Road, left into Dunbar Road, right into Wiggins	
	Road, left into an On-Ramp to the Western Freeway(N3), Eastbound, along the N3, left into an Off-Ramp to Berea	۱
	Road North, into Old Dutch Road, right into Market Road, right into Leopold Street, into Conongate Road and	
	proceed to the end point at Conongate Road south taxi rank.	
	"RESTRICTED FROM PICKING UP ALONG BEREA ROAD SOUTH AND WEST STREET"	
	RETURN JOURNEY - FROM CANONGATE SOUTH TAXI RANK (DURBAN) TO: ENSIMBINI (PUTNEY PL.) into	
	Canongate Road, into the Western Freeway, (N3), Westbound left into an off-Ramp to Brickfield Road, left into Brickfield Road, right into Jan Smuth Highway, left into Bellair Road, right into Wiggins Road, left into Dunbar Road,	
	right into Borough Road, right into Nubian Avenue and proceed to the end point at the intersection of Nubian	'
	Avenue and Putney Place and Stafford Crescent.	
	RETURN JOURNEY - FROM VICTORIA STREET TAXI STOP TO STARTING POINT: ENSIMBINI - PUTNEY	
	PLACE.	
	From a pick up point on Victoria Street, right into Queen street, right into Russell Street, left into Leopold Street,	
	into Canongate Road, into the Western Freeway (N3), Westbound, left into an Off-Ramp to Brickfield Road, left	
	into Brickfield Road, right into Jan Smuts Highway, left into Bellair Road, right into Wiggins Road, left into Dunbar	
	Road, right into Borough Road, right into Nubian Avenue to the starting point at the intersection of Nubian Avenue	
	and Putney/Stafford Crescent.	
12.3	Route 3 INWARD JOURNEY - FROM RANK NO.70 (DUNBAR ROAD) CATO MANOR TO DURBAN	
	(CANONGATE SOUTH TAXI RANK)	
	From Rank No.70 on Dunbar Road, along Dunbar Road, right into Wiggins Road, left into Bellair Road, right into	
	Jan Smuts Highway, left into Brickfield Road, left into Randles Road, left into an On-Ramp to the Western	
	Freeway, (N3), Eastbound, (N3), along the N3, left into an Off-Ramp to Berea Road North, along Berea Road	
	North, into Old Dutch Road, right into Market Road, right into Leopold Street, into Canongate Road and proceed to	וי
	the end point at Canongate South taxi rank. RETURN JOURNEY - FROM CANONGATE ROAD SOUTH TAXI RANK (DURBAN) TO STARTING POINT:	
	RANK NO:70 (DURBAR ROAD) CATO MANOR.	
	Into Canongate Road, into Western Freeway (N3), Westbound, left into an Off-Ramp to Brickfield Road, left into	
	Brickfield Road, right into Jan Smuts Highway, left into Bellair Road, right into Wiggins Road, left into Dunbar	
	Road, along Dunbar Road and proceed to rank no:70 on DunbarRoad.	
	RETURN JOURNEY - FROM VICTORIA STREET TAXI STOP TO STARTING POINT: RANK NO:70 (DUNBAR	
	ROAD) CATO MANOR.	
	From pick up point on victoria Street, right into Queen Street, right into Russel Street, left into Leopold Street, into	
	Canongate Road, into the western Freeway (N3) Westbound, left into an Off-Ramp to Brickfield Road, left into	
	Brickfield Road, right into Jan Smuts Highway, left into Bellair Road, right into Wiggins Road, left into Dunbar	
	Road, along Dunbar Road and proceed to rank no:70 on Dunbar Road.	
1		



on Dunbar Road.

		transport Department: Transport Province of KwaZulu-Natal		GAZETTE LGKZNG23-2017-SEP REGION: ALL
1)	Application N	Number: APP0091866	2)	Gazette Number: LGKZNG23-2017-SEP
3)	ID NO. 2006/0	KUSASA COMMODITIES 395 024132/07 NOT AVAILABLE	4)	Applicant Address: PRIVATE BAG 1661 BERGVILLE KWA-ZULU NATAL 3350
5)	Existing Lice ID NO. NOT A	nce Holder: NOT APPLICABLE APPLICABLE	6)	Existing Licence Holder Address: NOT APPLICABLE
7)	Type of appli	cation: NEW OPERATING LICENCE	8)	Operating Licence Number: NOTAVAILABLE
9)	Vehicle Type	: OTHER	10)	1 X 22 (SEATED) + 0 (STANDING)
11)	Region: UTH	UNGULU		
12.1	NEWSTAN	MMENCE ON THE P288 AT ZWELISHA ,TR ND AND BONJANENI AND BACK ALONG TH VITZERLAND.		TO AMAZININI ,THEN TO ON THE P304 AT 4 TO LANGKLOOF AND ONTO THE R74 TO

			transport Department: Transport Province of KwaZulu-Natal		GAZETTE LGKZNG23-2017-SEP REGION: ALL
		200			
1)	Ар	plication N	lumber: APP0091898	2)	Gazette Number: LGKZNG23-2017-SEP
3)	ĪD	NO. 68053	S MAKHATHINI 05466084 CHESTERVILLE WESTVILLE TA	4)	Applicant Address: 679 ROAD 13 CHESTERVILLE KWAZULU NATAL 4091
5)			nce Holder: NOT APPLICABLE APPLICABLE	6)	Existing Licence Holder Address: NOT APPLICABLE
7)	Ту	pe of appli	cation: NEW OPERATING LICENCE	8)	Operating Licence Number: NOTAVAILABLE
9)	Ve	hicle Type	: MINIBUS TAXI	10)	1 X 9-16 (SEATED) + 0 (STANDING)
11)	Re	gion: DUR	BAN CENTRAL		
12.1		FROM CH RANK).	ESTERVILLE TOWNSHIP, CHESTERVILLE E	EXTEN	ISION 1&2 TO DURBAN (TOMATOHALL TAXI
		INTO DEN ROAD, TU FRANCOIS WARWICK STREET) STREET) MARKET F	IIS SHEPSTONE ROAD, INTO CHESTERVILI IRN RIGHT INTO BOOTH ROAD, LEFT TO BI S ROAD, TURN LEFT INTO UMBILO ROAD, (AVENUE, RIGHT INTO ALICE STREET, RI OR{ LEFT INTO WEST STREET, TURN LEFT TURN RIGHT INTO RUSSELL STREET, TUR	LE EX Ellaii Turn Ght II T Intc N Lef	RIGHT INTO BEREA ROAD (LEFT INTO NTO SOLDIERS' WAY, RIGHT INTO PINE ALIWAL STREET, TURN LEFT INTO PINE
		RETURN.			
	FROM WARWICK AVENUE (TOMATO HALL TAXI RANK) TURN LEFT INTO WEST STREET, TURN RIGHT INTO SYDNEY ROAD, TURN RIGHT INTO FRANCOIS ROAD, LEFT INTO BELLAIR ROAD RIGHT INTO BOOTH ROAD, TURN LEFT INTO DENIS SHEPSTONE INTO CHESTERVILLE EXTENSION AND RETURN ALONG DENIS SHEPSTONE ROAD, INTO NGWENYA ROAD, TURN LEFT INTO A ROAD LEADING TO CHESTERVILLE EXTENSION 2 AND PROCEED TO CHESTERVILLE TOWNSHIP.				
			ASSENGERS TO BE PICKED ALONG WEST		
12.2	FROM CHESTERVILLE EXTENSION 3 INTO CHESTERVILLE TOWNSHIP, INTO CHESTERVILLE EXTENSION 2 INTO NGWENYA ROAD, INTO DENNIS SHEPSTONE ROAD, INTO CHESTERVILLE EXTENSION 1 RETURN ALONG DENNIS SHEPSTONE TURN RIGHT INTO BOOTH ROAD, RIGHT INTO BELLAIR ROAD TAXI RANK ON BELLAIR ROAD OPPOSITE INKOSI ALBERT LUTHULI(CATO MANOR) HOSPITAL.				
	FROM THE TAXI RANK ON BELLAIR ROAD OPPOSITE INKOSI ALBERT LUTHULI (CATO MANOR) HOSPITAL, RIGHT INTO BELLAIR ROAD, LEFT INTO BOOTH ROAD, LEFT INTO DENNIS SHEPSTONE ROAD INTO CHESTERVILLE EXTENSION RETURN ALONG DENNIS SHEPSTONE ROAD INTO NGWENYA ROAD, LEFT INTO ROAD LEADING TO CHESTERVILLE EXTENSION 2 INTO CHESTERVILLE TOWNSHIP THEN INTO CHESTERVILLE EXTENSION 3 TAXI RANK.				

		transport Department: Transport Province of KwaZulu-Nata	al	GAZETTE LGKZNG23-2017-SEP REGION: ALL
12.3	FROM DL	JRBAN TO WESTVILLE PRI	SON.	
	CANONG	ATE ROAD INTO THE WES	SITY AVENUE TAXI RANK INTO WARWICK TERN FREEWAY (N3), LEFT INTO AN OFF ON LEADING TO THE WESTVILLE PRISON	-RAMP INTO SPINE ROAD
	RETURN			
	EASTBOU ROAD BE	JND, INTO OLD DUTCH RO	PINE ROAD LEFT INTO ON RAMP INTO TH DAD, RIGHT INTO MARKET ROAD, RIGHT I CET, RIGHT INTO AGAIN INTO SERVICE R	INTO SERVICE STATION
	IN TERM ASSOCIA ROUTE A 2.1 THE F RECOM 2.2 THAT CENTR ASSOC	TION WHO ARE PERMITTE S AT20/11/2003 ARE AMEN ROUTE TO BE USED IS THA MENDATION OF ETHEKW NO PICKING UP OR DROP RE OR ON SPINE ROAD,IS F	PERMITS OF MEMBERS OF CHASTERVIL ED TO OPERATE THE DURBAN PAVILLION NDED AS FOLLOWS: AT AS GIVEN AS PER THE VINI MUNICIPALITY AND PPING AT THE PAVILLION SHOPPING PERMITTED UNTIL SUCH TIME AS THE O RANK ON THE PAVILLION PROPERTY	
	2.3 THAT RANK.	THE ASSOCIATION UTILIZ	ES THE UNIVERSITY AVENUE TAXI	
	3. THAT WHEN AS REC	THE ETHEKWINI MUNICIPA	ABLE BY THE BOARD AT THE STAGE ALITY HAS MADE RECOMMENDATIONS A VEHICLES NEEDED TO SATIFY THE OUTE.	١RE
12.4	3 B: FRO	M CHESTERVILLE EXTENS	SION 1, 2 & 3 TO INKOSI ALBERT LUTHUL	I(CATO MANOR) HOSPITAL.
	CHESTER CHESTER RIGHT IN	RVILLE EXTENSION 2 INTO RVILLE EXTENSION 1, RET	RVILLE EXTENSION 3 INTO CHESTERVIL NGWENYA ROAD , INTO DENNIS SHEPS URN ALONG DENNIS SHEPSTONE, TURN ANK ON BELLAIR ROAD OPPOSITE INKO	TONE ROAD, INTO I RIGHT INTO BOOTH ROAD,
	RETURN			
	HOSPITA ROAD IN ⁻ ROAD, LE	L, RIGHT INTO BELLAIR RO TO CHESTERVILLE EXTEN	ROAD OPPOSITE INKOSI ALBERT LUTHI DAD, LEFT INTO BOOTH ROAD, LEFT INT SION RETURN ALONG DENNIS SHEPSTO TO CHESTERVILLE EXTENSION 2 INTO C SION 3 TAXI RANK.	O DÈNNIS SHEPSTONE DNE ROAD INTO NGWENYA
12.5	FROM CH	ESTERVILLE TO DURBAN		
	ROAD IN BELLAIR TURN LEI INTO MAI TAXI RAN TURN LEI LEFT INT HIGHWAN	TO NETLLETON ROAD, INT ROAD, INTO JAN SMUTS H FT INTO BEREA ROAD NOI RKET ROAD OR RIGHT INT IK AND RETURN AS FOLLO FT INTO CANONGATE ROA O BRICKFIELD ROAD OFF- Y, TURN LEFT INTO BELLA DCEED ALONG MAHLATHI	LE EXTENSION 3 TO CHESTERVILLE TO TO WIGGINS ROPAD, TURN RIGHT INTO V HIGHWAY, TURN LEFT INTO BRICKFIELD RTH, PROCEED TO OLD DUTCH ROAD, IN TO A SRVICE ROAD BEHIND ENGLISH MA DWS: FROM TOMATO HALL TAXI RANK IN AD, PROCEED THE WESTERN FREEWAY RAMP, TURN LEFT INTO BRICKFIELD, TU IR ROAD, TURN RIGHT INTO WIGGINS RO TO CHESTERVILLE TOWNSHIP AND TO C	VIGGINS ROAD, LEFT INTO ROAD, TURN LEFT INTO N3 NTO ALICE STREET (RIGHT RKET) INTO TOMATO HALL ITO WARWICK AVENUE, (N3), WESTBOUND, TURN JRN RIGHT INTO JAN SMUTS DAD, INTOMAHLATHI ROAD

		transport Department: Transport Province of KwaZulu-Nata	al	GAZETTE LGKZNG23-2017-SEP REGION: ALL
12.6	INTO CHE BOOTH R TURN LEF INTO ALIO STREET, RUSSELL	ESTERVILLE EXTENSION1, OAD, LEFT INTO BELLAIR FT INTO UMBILO ROAD, TU CE STREET,RIGHT INTO SO TURN LEFT INTO ALIWAL STREET, TURN LEFT INTO	N 2,TURN INTO NGWENYA ROAD, INTO D RETURN ALONG DENNIS SHEPSTONE R ROAD RIGHT INTO UMBILO ROAD RIGHT JRN RIGHT INTO BEREA ROAD (LEFT INT DLDIER WAY, RIGHT INTO PINE STREET. STREET, TURN LEFT INTO PINE STREET D LEOPOLD, LEFT INTO MARKET ROAD, I TOMATO HALL TAXI AND RETURN.	OAD, TURN RIGHT INTO INTO FRANCOIS ROAD, O WARWICK AVENUE RIGHT OR {LEFT INTO WEST },TURN RIGHT INTO
	INTO SYD BOOTH R ALONG D	NEY ROAD, TURN RIGHT OAD, TURN LEFT INTO DE ENNIS SHEPSTONE, INTO	D HALL TAXI RANK) TURN LEFT INTO WE INTO FRANCOIS ROAD, LEFT INTO BELL/ NNIS SHEPSTONE, INTO CHESTERVILLE NGWENYA ROAD, TURN LEFT INTO A RO PROCEED TO CHESTERVILLE TOWNSHI	AIR ROAD, RIGHT INTO EXTENSION AND RETURN DAD LEADING TO
12.7	FROM DU	RBAN TO DURBAN WEST	/ILLE UNIVERSITY	
	FROM WI ROAD, PF TURN RIG RESIDEN TURN LEF PROCEEL	ROCEED INTO N3 WESTBC GHT INTO JAN SMUTS HIGI TIAL AREA, RETURN ALON FT INTO LEFT INTO UNIVEI	RN LEFT INTO WARWICK AVENUE, TURN JUND HIGHWAY, TURN LEFT INTO JAN SI HWAY TURN LEFT INTO FORTY FIFTH RC IG FORTY FIFTH ROAD, TURN LEFT INTC RSITY ROAD OFF RAMP, TURN RIGHT IN DURBAN WESTVILLE CAMPUS. FROM DI	MUTS HIGHWAY OFF RAMP, DAD VIA ETHEMBENI DJAN SMUTS HIGHWAY, TO UNIVERSITY ROAD AND
	FROM UN RAMP INT RESIDEN HIGHWAY ROAD, IN INTO COM STREET INTO LEC	O JAN SMUTS HIGHWAY, TIAL AREA,AND RETURN A (,TURN LEFT INTO N3 HIGH TO ALICE STREET,TURN R /MERCIAL ROAD, TURN RI FAXI RANK, PROCEED ALC	STVILLE CAMPUS ALONG UNIVERSITY F TURN RIGHT INTO FORTY FIFTH ROAD V ALONGFORTY FIFTH ROAD, TURN RIGHT HWAY ON RAMP, JOIN N3 EASTBOUND H RIGHT INTO SOLDIERS WAY INTO GARDII IGHT INTO WALNUT ROAD, TURN RIGHT ING PINE STREET TURN RIGHT INTO RU HT INTO THE FEEDER ROAD LEADING TO	IA ETHEMBENI INTO JAN SMUTS IIGHWAY, OLD DUTCH NER STREET, TURN LEFT INTO PINE STREET VIA PINE SSELL STREET, TURN LEFT

		transport Department: Transport Province of KwaZulu-Natal			GAZETTE LGKZNG23-2017-SEP REGION: ALL
1)		Number: APP0091930	2)	Gazette Number: LGI	KZNG23-2017-SEP
3)	Applicant: TL ID NO. 64092 Association:		4)	Applicant Address: E897 NTUZUMA T/SH KWA MASHU, DURB/ KWAZULU-NATAL 4061	
5)	Existing Lice ID NO. NOT A	nce Holder: NOT APPLICABLE APPLICABLE	6)	Existing Licence Hol NOT APPLICABLE	der Address:
7)	Type of appli	cation: NEW OPERATING LICENCE	8)	Operating Licence N	umber: NOTAVAILABLE
9)	Vehicle Type	: MINIBUS	10)	1 X 15 (SEATED) + 0	(STANDING)
11)		ATER NORTH			
12.1	FROM KW ROAD, IN TO THE R 6.1.1 ALTE FROM KW ROAD, IN UMBHALA INNER CII NEAR BHI 6.2. BEST FROM BE PROCEEL ITHENDEI 6.3. KWAM FROM KW HIGHWAY TO ANY C	SHU TO NTUZUMA /AMASHU MAIN TAXI RANK ON MALANDEL. TO ITHENDELE DRIVE AND PROCEED TO T ANK ON ITHENDELE DRIVE NEAR BHEKUZ ERNATIVE ROUTE /AMASHU MAIN TAXI RANK ON MALANDEL. TO UNDIYAZANA GROVE, INTO INGCEBO D NNE, RIGHT INTO IHOBHE AVENUE, LEFT IN RCLE ROUTES WITHIN NTUZUMA TAKE-OL EKUZULU DROVE. ER'S TAXI RANK TO NTUZUMA STER'S TAXI RANK TO NTUZUMA STER'S TAXI RANK, LEFT INTO NTUZUMA / O TO ANY OF THE INNER CIRCLE ROUTE(S) LE DRIVE AND BHEKUZULU DRIVE TAXI RA /ASHU CROSSROADS TO NTUZUMA /AMASHU CROSSROADS TAXI RANK, LEFT ' (M25), LEFT INTO NTUZUMA ACCESS ROA OF THE INNER CIRCLE ROUTE(S) 1 TO 4 AB /LU DRIVE TAXI RANK.	THE IN CULU I A ROA DRIVE NTO IT JT ANI JT ANI ACCES) 1 TC NK.	INÉR CIRCLE ROUTES ORIVE. AD, INTO BHEJANE RC , RIGHT INTO IBHUCU 'HENDELE DRIVE AND D TO THE END POINT SS ROAD, RIGHT INTO 4 ABOVE, AND TO TH MALANDELA ROAD, I GHT INTO ITHENDELE	S WITHIN NTUZUMA AND DAD, LEFT INTO NYALA DRIVE, RIGHT INTO D PROCEED TO THE ON ITHENDELE DRIVE D ITHENDELE DRIVE AND HE END POINT ON
12.2	ROAD INT ROAD ALC ALONG AL FROM CE ALBERT S AND PRO FROM SO CANONG LEOPOLD INTO KW/ NTUZUMA FROM TH ALONG AL DRIVE LE HIGHWAY INTO TAN	LDIER'S WAY TAXI RANK RIGHT INTO FIEL O NORTH COAST ROAD INTO KWAMASHU ONG NTUZUMA ACCESS ROAD RIGHT INTO NY OF THE INNER CIRLE ROUTES WITHIN NTENARY ROAD TAXI RANK RIGHT INTO N STREET INTO UMGENI ROAD INTO NORTH CEED TO THE END POINT ALONG ROUTES LDIER'S WAY TAXI RANK RIGHT INTO FIEL ATE ROAD OR FROM CENTENARY ROAD T STREET INTO CANONGATE ROAD INTO T MASHU HIGHWAY (M25) AND PROCEED T A TO PHOENIX (UMHLANGA) E STARTING POINT (ITHENDELE DRIVE TA NY OF THE INNER CIRCLE ROUTES 1 TO 4 FT INTO NTUZUMA ACCESS ROAD INTO IN ' RIGHT INTO INTO M41 LEFT INTO UMHLAI AGER WAY RIGHT INTO LAGOON DRIVE R THE M4 RIGHT INTO ARGYLE ROAD LEFT	I HIGH D ITHE NTUZ IARKE COAS S IN 5. D STF AXI R. HE WI O THE XI RA WITH IDUST NGA F IGHT	IWAY (M25) LEFT INTO ENDELE DRIVE AND P UMA. ET ROAD LEFT INTO A T ROAD INTO KWAMA 1 ABOVE. REET LEFT INTO LEOF ANK RIGHT INTO MAR ESTERN FREEWAY (N E END POINT ALONG F NK)NEAR KWANOZAZ IN NTUZUMA TOWNSI RIAL PARK ROAD LEF ROCKS DRIVE INTO LI INTO LIGHT HOUSE R	O NTUZUMA ACCESS ROCEED TO NTUZUMA ALICE STREET LEFT INTO ASHU HIGHWAY (M25) POLD STREET INTO RKET ROAD RIGHT INTO I3) INTO THE N2 LEFT ROUTES IN 5.1 ABOVE. A SHOPPING CENTRE HIP ALONG ITHENDELE T INTO PHOENIX GHTHOUSE ROAD LEFT COAD LEFT INTO AN ON
) TO THE RANK (S) AS PER ANY OF THE R LEFT INTO THE N2 RIGHT INTO THE M41 A			

		transport Department: Transport Province of KwaZulu-Natal		GAZETTE LGKZNG23-2017-SEP REGION: ALL
12.4	NTUZUM	A TO VERULAM		
	ALONG A LEFT INT INTO R10 IRELAND	NY OF THE INNER CIRCLE F O NTUZUMA ACCESS ROAD 2 PASS WHITE HOUSE SHO STREET AND PROCEED TO	DELE DRIVE TAXI RANK) NEAR KWANOZ ROUTES WITHIN NTUZUMA TOWNSHIP A RIGHT INTO KWAMASHU HIGHWAY (M2 PPPING CENTRE ALONG R102 RIGHT INT AN APPROVED TAXI RANK ON IRELANI	ALONG ITHENDELE DRIVE 25) ALONG THE M25 LEFT TO WICK STREET LEFT INTO
	ALONG T		TO NTUZUMA ACCESS ROAD INTO INDU R102 AND PROCEED TO VERULAM AS I	
	RESTRIC	TION: NO PICKING UP OF PA	ASSENGERS ON PHOENIX HIGHWAY.	
12.5	ANY OF T LEFT INT N2 ALON JOHNS A	THE INNER CIRCLE ROUTES O NTUZUMA ACCEDD ROAL G THE N2 LEFT INTO INAND	ENDELE DRIVE NEAR KWANOZAZA SHO 5 1 TO 4 WITHIN NTUZUMA TOWNSHIP A D RIGHT INTO KWAMASHU HIGHWAY (M: A ROAD (M21) OFF RAMP RIGHT INTO U AIN ROAD LEFT INTO MOODIE STREET F DN HILL STREET.	LONG ITHENDELE DRIVE 25) TURN RIGHT INTO THE IMGENI ROAD (M19) INTO ST
	FROM TH ALONG T	HE N2 INTO THE N3 INTO TH	ALONG THE ROUTES INDICATED ABOV HE M13 RIGHT INTO OLD MAIN ROAD RIG CEED TO THE END POINT ON HILL STRE	GHT INTO MOODIE STREET
	ROAD (M REGENT ROAD RIO INTO KYA	19) ALONG THE M19 RIGHT STREET RIGHT INTO CHELS GHT INTO OLD MAIN ROAD ALAMI ROAD INTO CIRCUIT I	ALONG THE ROUTES INDICATED ABOV INTO OTTO VOLEK ROAD LEFT INTO SH SEA AVENUE LEFT INTO CHELSEA AVEN RIGHT INTO TRAFFORD ROAD LEFT INT ROAD LEFT INTO MALCOLM ROAD LEFT OLD MAIN ROAD RIGHT INTO MOODIE S I RANK ON HILL STREET.	IEPSTONE ROAD LEFT INTO NUE LEFT INTO ESCOM O HILLCLIMB ROAD LEFT INTO ALBERT ROAD LEFT
12.6	(S) 1 TO 4 COAST R OR RIGH	4 ABOVE INTO NTUZUMA AC OAD INTO UMGENI ROAD (F	NEAR KWANOZAZA SHOPPING CENTR CESS ROAD RIGHT INTO KWAMASHU HIG PROCEED TO SOLDIER'S WAY AND TO S TREET RIGHT INTO WARWICK AVENUE AD TAXI RANK.	GHWAY (M25) INTO NORTH SOLDIER'S WAY TAXI RANK
	INNER CI (M25) RIC	RCLE ROUTES WITHIN NTU	NEAR KWANOZAZA SHOPPING CENTR ZUMA AS PER ROUTES 1 TO 4 ABOVE II D INANDA ROAD (M21) INTO SEA COW L D TO THE END POINTS AS IN 1.1 ABOVE	NTO KWAMASHU HIGHWAY AKE ROAD RIGHT INTO
	INTO INA		OVE INTO KWAMASHU HIGHWAY (M25 I P LEFT INTO UMGENI ROAD (M19) ALON N 1.1	
	N2 LEFT PROCEE	INTO THE N3 ALONG THE N	BOVE INTO KWAMASHU HIGHWAY RIGH 3 INTO OLD DUTCH ROAD (LEFT INTO C XI RANK OR INTO ALICE STREET RIGHT RANK.	ENTENARY ROAD AND
	ROAD IN RIGHT IN SOLDIER WAY TAX	TO UMGENI ROAD LEFT INT TO BAY TERRACE RIGHT IN 'S WAY RIGHT INTO QUEEN	BOVE INTO KWAMASHU HIGHWAY (M25 O ARGYLE ROAD RIGHT INTO BRICKHIL ITO STANGER STREET LEFT INTO ORD STREET RIGHT INTO FIELD STREET AN STREET RIGHT INTO WARWICK AVENUE AD TAXI RANK.	L ROAD INTO POINT ROAD JANCE ROAD LEFT INTO ID PROCEED TO SOLDIER'S

			transport Department: Transport Province of KwaZulu-Natal		GAZETTE LGKZNG23-2017-SEP REGION: ALL
1)	Ар	plication N	lumber: APP0092005	2)	Gazette Number: LGKZNG23-2017-SEP
3)	Ъ	NO . 73101	MAPHUMULO 65416088 MGUGU TAXI OWNERS ASSOCIATION	4)	Applicant Address: ODIDINI RESERVE P O UMBUMBULU BOX NO 35148 KWAZULU NATAL 4105
5)			nce Holder: NOT APPLICABLE APPLICABLE	6)	Existing Licence Holder Address: NOT APPLICABLE
7)	Ту	pe of appli	cation: NEW OPERATING LICENCE	8)	Operating Licence Number: NOTAVAILABLE
9)	Ve	hicle Type	: MINIBUS TAXI	10)	1 X 9-16 (SEATED) + 0 (STANDING)
11)	Re	gion: NINC	GIZMU 1		
12.1	I	MGUGU -	ISIPINGO.		
		LOADING LEFT TO I LOADING D984 IS A HWAYI ST OFF LOA AT KWA I STOPS UI	MPULO FOLLOWING D984 AND RIGHT TO OR LOADING , D989 IS AN ALTERNATIVE T N ALTERNATIVE ROUTE TO D985 STILL OF ILL OFF LOADING P1070 PROCEEDING TO DING, P1070 ALSO PROCEEDING TO NGOI	TO DS ESIWI TO DS F LO O KWA O KWA LOSHI NI , MF RIGHT	083 STILL OFF LOADING OR LOADING, ODIDINI EBENI OR PROCEEDING WITH D985 STILL OFF 85 STILL OFF LOADING OR LOADING D983 AND ADING OR LOADING. ODINDINI OFF RAMP TO A- NAGALELA THEN TO ILLOVU RIVER STILL NI OFF LOADING AND LOADING, D985 ENDS PULO, HWAI, LOAD AND OFF LOADING ALL

		transport Department: Transport Province of KwaZulu-Natal		GAZETTE LGKZNG23-2017-SEP REGION: ALL	
1)		Number: APP0092032	2)	Gazette Number: LGKZNG23-2017-SEP	
3)	Applicant: SS ID NO. 83082 Association:		4)	Applicant Address: 17 ALOE AMANZIMTOTI KWA-ZULU NATAL 4125	
5)	Existing Lice ID NO. NOT A	ence Holder: NOT APPLICABLE APPLICABLE	6)	Existing Licence Holder Address: NOT APPLICABLE	
7)	Type of appl	ication: NEW OPERATING LICENCE	8)	Operating Licence Number: NOTAVAILABLE	
9)	Vehicle Type	: MINIBUS	10)	1 X 15 (SEATED) + 0 (STANDING)	
11)	Region: NING	GIZMU 1			
12.1	TOWARD OF PASSI NKONKA NDABEZI	S MALUKAZI TOWNSHIP. AFTER PASSING ENGERS GOING TO FOLWENI, PASSING E	MBHC MATS GARA	MAIN ROAD, TURN RIGHT TO M35, PROCEED OKODWENI BRIDGE, DROPPING AND PICKING HENI AMHLOPHE, NSIMBINI, POLICE STATION, GE, FOLWENI POLICE STATION, TURN LEFT 'URN BACK ON THE SAME ROUTE.	
12.2	2. FOLWE	INI TO JACOBS.			
	FROM FOLWENI TAXI RANK ON NDABEZITHA ROAD, PROCEED ALONG NDABEZITHA ROAD, TURN RIGHT M35, TURN LEFT TO OLD MAIN ROAD, INTO JEFFELS ROAD, INTO WILCOX ROAD, PASS TRADE CENTRE, TURN RIGHT TO PROSPECTON ROAD, TURN LEFT INTO N2, PASS DURBAN INTERNATIONAL AIRPORT, LEFT INTO INKOSI ALBERT LUTHULI HIGHWAY, TURN OFF MEREWENT, RIGHT DURANTA ROAD, TURN LEFT LANSDOWNE ROAD, RIGHT LERWICK ROAD, LEFT CHAMBERLAIN ROAD, LEFT BLUFF ROAD, TURN RIGHT BLAFOUR ROAD, PROCEED STRAIGHT THEN TURN LEFT INTO TEAKWOOD ROAD, INTO JACOBS ROAD, TURN AROUND AT THE M4 INTERCHANGE, BACK ALONG BALFOUR ROAD, RIGHT INTO QUALITY STREET, LEFT M4 / INKOSI ALBERT LUTHULI HIGHWAY, LEFT N2, RIGHT PROSPECTON ROAD, LEFT OLD MAIN ROAD, RIGHT TO JADWAT STREET, INTO ISIPINGO TAXI RANK.				
12.3	3. FOLWE	INI TO PROSPECTON.			
	PROCEEL PASS TO	D ALONG M35, LEFT INTO OLD MAIN ROAD), TUR NUE E) ALONG NDABEZITHA ROAD, TURN RIGHT M35, N RIGHT JEFFELS ROAD, INTO JOYNER ROAD, EAST, TURN RIGHT PROSPECTON ROAD, LEFT OVED RANK AT ISIPINGO.	
12.4	4. FOLWE	INI TO WINKELSPRUIT.			
	ROAD, TU MBHOKO AMANZIM ALONG R JADWAT	JRN RIGHT JEFFELS ROAD, INTO JOYNER DWENI BRIDGE, PASS ATHLONE PARK, KI	ROAE NGSW I AROI	VAY HOSPITAL, PROCEED ALONG R102, PASS UND AT THE WINKELSPRUIT TESTING CENTRE,	
12.5	5. GOLOK	CODO RESERVE TO ISIPINGO			
	PASSING NKONKA SCHOOL,	MALUKAZI TOWNSHIP, PROCEED ALONG RESERVE, NSIMBINI POLICE STATION, TU	M35, RN LE	RIGHT OLD MAIN ROAD, TURN RIGHT M35, PASSING AMATSHE AMHLOPHE RESERVE, EFT GOLOKODO HIGHWAY, PASS GOLOKODO AROUND AT ANGLICAN CHURCH, RETURN TO	



Department: Transport **Province of KwaZulu-Natal**



12.6 FOLWENI TO DURBAN

STARTING POINT ON D994, PASSING DEPARTMENT OF AGRICULTURE, NJAPHA STORE, ZAMAKAHLE STORE, CHARLES SABLEO HIGH SCHOOL, NATHANIEN HP SCHOOL, TURN RIGHT R603, LEFT M35, LEFT OLD MAIN ROAD, INTO JEFFELS ROAD, INTO WILCOX ROAD, PASS TRADE CENTRE, RIGHT R102/PROSPECTO ROAD, LEFT N2, LEFT INTO M4, LEFT MOORE ROAD, RIGHT WARWICK AVENUE, INTO UNIVERSITY AVENUE AND PROCEED TO THE UNIVERSITY CAR PARK RANK.

RETURN TRIP.

FROM UNIVERSITY AVENUE, TURN RIGHT LANCERS ROAD, LEFT WILLS ROAD, LEFT SYRINGA ROAD, LEFT BEREA ROAD, INTO WEST STREET, RIGHT PARK STREET, INTO M4 / INKOSI ALBERT LUTHULI HIGHWAY, LEFT N2, PASS DURBAN INTERNATIONAL AIRPORT, TURN RIGHT PROSPECTON ROAD, LEFT WILCOX ROAD, INTO JEFFELS ROAD, RIGHT M35, PASSING MALUKAZI TOWNSHIP, AFTER MBHOKODWENI BRIDGE, PICK AND DROP OFF PASSENGERS, LEFT NDABEZITHA ROAD AND RANK AT FOLWENI TAXI RANK.

			transport Department: Transport Province of KwaZulu-Natal		GAZETTE LGKZNG23-2017-SEP REGION: ALL
1)	Ар	plication N	Jumber: APP0092047	2)	Gazette Number: LGKZNG23-2017-SEP
3)	ΙD	NO. 74102	K SITHOLE 95362085 CHESTERVILLE WESTVILLE TA	4)	Applicant Address: 512 HOUSE 8 CHESTERVILLE DURBAN KWA ZULU NATAL KWA-ZULU NATAL 4001
5)			nce Holder: NOT APPLICABLE APPLICABLE	6)	Existing Licence Holder Address: NOT APPLICABLE
7)	Ту	pe of appli	cation: NEW OPERATING LICENCE	8)	Operating Licence Number: NOTAVAILABLE
9)	Ve	hicle Type	: MINIBUS TAXI	10)	1 X 9-16 (SEATED) + 0 (STANDING)
11)	Re	gion: DUR	BAN CENTRAL		
12.1		RANK). INWARD F INTO DEN ROAD, TU FRANCOI WARWICH STREET) STREET) MARKET I RANK ANI RETURN. FROM W/ INTO SYD BOOTH R ALONG D	ROUTE: FROM CHESTERVILLE, CHESTERVI IIS SHEPSTONE ROAD, INTO CHESTERVIL IRN RIGHT INTO BOOTH ROAD, LEFT TO B S ROAD, TURN LEFT INTO UMBILO ROAD, C AVENUE, RIGHT INTO ALICE STREET, RI OR{ LEFT INTO WEST STREET, TURN LEFT TURN RIGHT INTO RUSSELL STREET, TUF ROAD RIGHT INTO SERVICE ROAD BEHINI D RETURN AS FOLLOWS.	/ILLE I LE EX ELLAI TURN GHT I T INTC RN LEF D THE NK) TU ROAE E INTC ROAE	NTO SOLDIERS' WAY, RIGHT INTO PINE O ALIWAL STREET, TURN LEFT INTO PINE FT INTO LEOPOLD STREET, LEFT INTO ENGLISH MARKET, TO TOMATO HALL TAXI UNIT OF THE STREET, TURN RIGHT O, LEFT INTO WEST STREET, TURN RIGHT O, LEFT INTO BELLAIR ROAD RIGHT INTO O CHESTERVILLE EXTENSION AND RETURN O, TURN LEFT INTO A ROAD LEADING TO
12.2	2	FROM CH EXTENSIO EXTENSIO BELLAIR I HOSPITAI FROM TH HOSPITAI ROAD INT ROAD, LE	ROAD TAXI RANK ON BELLAIR ROAD OPP(E TAXI RANK ON BELLAIR ROAD OPPOSIT _, RIGHT INTO BELLAIR ROAD, LEFT INTO TO CHESTERVILLE EXTENSION RETURN A	E INKO BOOT LONG E EX	E TOWNSHIP, INTO CHESTERVILLE PSTONE ROAD, INTO CHESTERVILLE N RIGHT INTO BOOTH ROAD, RIGHT INTO INKOSI ALBERT LUTHULI(CATO MANOR) OSI ALBERT LUTHULI (CATO MANOR)



transportDepartment:

Transport Province of KwaZulu-Natal GAZETTE LGKZNG23-2017-SEP REGION: ALL

12.3 GENERAL CONDITIONS:1. ON THE INWARD JOURNEY TO TOMATO HALL TAXI RANK NO PASSENGERS MAY BE PICKED UP IN THE CBD AND ON THE RETURN JOURNEY NO PASSENGERS MAY BE SET DOWN IN THE CBD (TAKE CBD BEING BEREA STREET, ALICE STREET, SOLDIERS WAY, PINE STREET, WEST STREET, ALIWAL STREET, RUSSEL STREET, LEOPOLD STREET, SYDNEY ROAD, UMBILO ROAD PRAUCOIS AND LIKE) 2. PICKING UP OF PASSENGERS EN ROUTE IS SUBJECT TO AGREEMENT WITH AFFECTED TAXI ASSOCIATION AS CONTEMPLATED BY SECTION 88(2) (6) OF ACT 22 OF 2000.3. ON FORWARD JOURNEY NO PASSENGERS MAY BE PICKED UP ALONG WIGGINS ROAD FROM THE CORNER OF WIGGINS AND NEW DUNBAR ROADS (EGGUMENI) UNTIL REACHING BELLAIR ROAD AND ON THE RETURN JOURNEY NO PASSENGERS MAY BE SET DOWN ON THE SAME STRECH OFROAD. 4. PASSENGERS MAY ONLY BE PICKED OR SET DOWN AT DESIGNATED TAXI STOPS OR TAXI RANK AND BUS RANK OR BUS STOPS MAY NOT BE USED. 5. ENTRY OR RANKING ON PRIVATE PROPERTY IS NOT PERMITTED WITHOUT WRITTEN PERMISSION OF THE LANDLORD, A COPY OF WHICH MUST BE SUPPLIED TO THE BOARD. 6. WITHOUT HAVING ENTERED INTO AN AGREEMENT WITH OTHER OPERATORS ON A COMMON ROUTE, AS CONTEMPLATED BY SECTION 88(2) (B) OF ACT 22 OF 2000, THE PICKING UP OR SETTING DOWN OF PASSENGERS ON SUCH ROUTE IS NOT PERMITTED. A COPY OF SUCH AGREEMENT MUST BE SUPPLIED TO THE BOARD. 7. AT RANKS, WHETHER ON STREET OR OFF STREET, ONLY THE TAXIS THAT CAN BE ACCOMODATED IN THE DEMARCATED AREA MAY OCCUPY THE RANK, EXCESS VEHICLES MUST HOLD ELSEWHERE AT DESIGNATED HOLDING AREAS. 8. RANK PERMITS OR LETTERS OF AUTHORITY MUST BE PRODUCED INRESPECT OF ALL RANKS IN MUNICIPAL AREAS, IN PARTICULAR MAJORTOWNS AND CITIES AND IN PARTICULAR INTER-PROVINCIAL DESTINATIONS. 9. THE ALLOCATION OF ANY ROUTE OR PORTION OF A ROUTE IS SUBJECT TO THE CONDITION THAT IT HAS BEEN APPROVED AND ALLOCATED IN GOOD FAITH AND THAT SUCH ROUTE WILL BE INVALID SHOULD IT TRANSPIRE THAT THE ROUTE OR PORTION THERE OF WILL, OR HAS CAUSED CONFLICT DUE TO IT HAVING BEEN APPROVED BASED ON INCORRECT OR FALSE INFORMATION SUPPLIED TO THE BOARD OR AS ARESULT OF AN ERROR. IN SUCH INSTANCE THE OPERATING LICENCE MUST BE RETURNED TO THE BOARD FOR CORRECTION.10. THE VEHICLE MUST BE COVERED BY MOTOR VEHICLE INSURANCE ASWELL AS PERSONAL LIABILITY INSURANCE 3 B: FROM CHESTERVILLE EXTENSION 1, 2 & 3 TO INKOSI ALBERT LUTHULI(CATO MANOR) HOSPITAL. 12.4 INWARD JOURNEY: FROM CHESTERVILLE EXTENSION 3 INTO CHESTERVILLE TOWNSHIP, INTO CHESTERVILLE EXTENSION 2 INTO NGWENYA ROAD , INTO DENNIS SHEPSTONE ROAD, INTO CHESTERVILLE EXTENSION 1, RETURN ALONG DENNIS SHEPSTONE, TURN RIGHT INTO BOOTH ROAD, RIGHT INTO BELLAIR ROAD TAXI RANK ON BELLAIR ROAD OPPOSITE INKOSI ALBERT LUTHULI (CATO MANOR) HOSPITAL. RETURN. FROM THE TAXI RANK ON BELLAIR ROAD OPPOSITE INKOSI ALBERT LUTHULI (CATO MANOR) HOSPITAL, RIGHT INTO BELLAIR ROAD, LEFT INTO BOOTH ROAD, LEFT INTO DENNIS SHEPSTONE ROAD INTO CHESTERVILLE EXTENSION RETURN ALONG DENNIS SHEPSTONE ROAD INTO NGWENYA ROAD, LEFT INTO ROAD LEADING TO CHESTERVILLE EXTENSION 2 INTO CHESTERVILLE TOWNSHIP THEN INTO CHESTERVILLE EXTENSION 3 TAXI RANK. 12.5 FROM CHESTERVILLE TO DURBAN INWARD JOURNEY FROM CHERVILLE EXTENSION 3 TO CHESTERVILLE TOWNSHIP ALONG MAHLATHI ROAD INTO NETLLETON ROAD, INTO WIGGINS ROPAD, TURN RIGHT INTO WIGGINS ROAD, LEFT INTO BELLAIR ROAD, INTO JAN SMUTS HIGHWAY, TURN LEFT INTO BRICKFIELD ROAD, TURN LEFT INTO N3 TURN LEFT INTO BEREA ROAD NORTH, PROCEED TO OLD DUTCH ROAD, INTO ALICE STREET (RIGHT INTO MARKET ROAD OR RIGHT INTO A SRVICE ROAD BEHIND ENGLISH MARKET) INTO TOMATO HALL TAXI RANK AND RETURN AS FOLLOWS: FROM TOMATO HALL TAXI RANK INTO WARWICK AVENUE, TURN LEFT INTO CANONGATE ROAD, PROCEED THE WESTERN FREEWAY (N3), WESTBOUND, TURN LEFT INTO BRICKFIELD ROAD OFF-RAMP, TURN LEFT INTO BRICKFIELD, TURN RIGHT INTO JAN SMUTS HIGHWAY, TURN LEFT INTO BELLAIR ROAD, TURN RIGHT INTO WIGGINS ROAD, INTOMAHLATHI ROAD AND PROCEED ALONG MAHLATHI TO CHESTERVILLE TOWNSHIP AND TO CHESERVILLE EXTENSION 3 TAXI RANK.

		transport Department: Transport Province of KwaZulu-Natal		GAZETTE LGKZNG23-2017-SEP REGION: ALL
1)	Application N	Number: APP0092048	2)	Gazette Number: LGKZNG23-2017-SEP
3)	Applicant: SI ID NO. 72011 Association:		4)	Applicant Address: 159 GLEN ROAD MONTCLAIR DURBAN 4004
5)	Existing Lice ID NO. NOT A	nce Holder: NOT APPLICABLE APPLICABLE	6)	Existing Licence Holder Address: NOT APPLICABLE
7)	Type of appli	cation: NEW OPERATING LICENCE	8)	Operating Licence Number: NOTAVAILABLE
9)	Vehicle Type	: MINIBUS TAXI	10)	1 X 9-16 (SEATED) + 0 (STANDING)
11)	Region: DUR	BAN CENTRAL		
12.1	INWARD & TAXI STO FROM RA BELLAIR I ROAD, LE INTO AN (ROAD SO STREET F SOLDIER: ALTERNA FROM RA FRANCOI GALE STF LEFT INTO	JOURNEY- FROM RANK NO. 70 (DURBAR R P) NK NO.70 ON DURBAR ROAD, ALONG DUN ROAD, RIGHT INTO JAN SMUTS HIGHWAY, FT INTO AN ONRAMP TO THE WESTERN F OFF-RAMP T BEREA ROAD NORTH, RIGHT UTH, INTO BEREA ROAD, INTO WEST STR RIGHT INTO VICTORIA STREET TO THE EN S 'WAY BUS RANK. TIVE - ROUTE NK NO.70 ON DUNBAR ROAD ALONG DUN S ROAD, LEFT INTO UMBILO ROAD [RIGHT REET, RIGHT INTO MOORE ROAD, LEFT IN O CANONGATE ROAD AND PROCEED TO C	IBAR F LEFT REEW INTO EET L D OF I D OF I BAR F INTO TO WA	
	TO THE E	ND POINT ON VICTORIA STREET OPPOSIT	E SOI	LDIERS WAY BUS RANK.

-

		transport Department: Transport Province of KwaZulu-Natal	GAZETTE LGKZNG23-2017-SEP REGION: ALL
12.2	ENSIMBI	NI (PUTNEY PLACE) TO DURBAN (VICTORIA STREET TAXI STOP).	
	PLACE/ST DUNBAR HIGHWAY WESTERI NORTH, F INTO WES	IE STARTING POINT AT THE INTERSECTION OF NUBIAN AVENUE AN TAFFORD CRESCENT, ALONG NUBIAN AVENUE, LEFT INTO BOROUG ROAD, RIGHT INTO WIGGINS ROAD, LEFT INTO BELLAIR ROAD, RIG 7 LEFT INTO BRICKFIELD ROAD, LEFT INTO RANDLES ROAD, LEFT IN N FREEWAY (N3)EASTBOUND, ALONG THE N3, LEFT INTO AN OFF-R RIGHT INTO BOTANIC GARDENS ROAD, LEFT INTO BEREA ROAD SC ST STREET, LEFT INTO FIELD STREET, LEFT INTO QUEENS STREET TO THE END POINT OF VICTORIA STREET OPPOSITE SOLDIER'S WA	GH ROAD, LEFT INTO GHT INTO JAN SMUTS NTO AN ON-RAMP TO THE RAMP TO BEREA ROAD DUTH, INTO BEREA ROAD T, RIGHT INTO VICTORIA
	ALTERNA	ATIVE	
	PLACE/ST DUNBAR INTO BER WARWICH CANONG, QUEEN S SOLDIER' (CANONG AVENUE / ROAD, LE WESTERI NORTH, II	HE STARTING POINT AT THE INTERSECTION OF NUBIAN AVENUE AN TAFFORD CRESCENT, ALONG NUBIAN AVENUE, RIGHT INTO BOROM ROAD, LEFT INTO BOOTH ROAD, INTO FRANCOIS ROAD, LEFT INTO REA ROAD INTO WEST STREET OR INTO GALE STREET, RIGHT INTO K AVENUE {ALONG WARWICK AVENUE, LEFT INTO CANONGATE RO ATE SOUTH TAXI RANK} OR RIGHT INTO WEST STREET} LEFT INTO TREET, RIGHT INTO VICTORIA STREET TO THE END POINT ON VICT SWAY BUS RANK. INWARD JOURNEY - FROM ENSIMBINI (PUTNEY BATE SOUTH TAXI RANK)FROM THE STARTING POINT AT THE INTEF AND PUTNEY PLACE/STAFFORD CRESCENT, ALONG NUBIAN AVEN EFT INTO DUNBAR ROAD, RIGHT INTO WIGGINS ROAD, LEFT INTO A N FREEWAY(N3), EASTBOUND, ALONG THE N3, LEFT INTO AN OFF-F NTO OLD DUTCH ROAD, RIGHT INTO MARKET ROAD, RIGHT INTO LI ATE ROAD AND PROCEED TO THE END POINT AT CANONGATE ROA	JGH ROAD, RIGHT INTO DUMBILO ROAD (RIGHT DOORE ROAD, LEFT INTO DAD AND PROCEED TO FIELD STREET, LEFT INTO FORIA STREET OPPOSITE PLACE) TO DURBAN RSECTION OF NUBIAN JUE, LEFT INTO BOROUGH N ON-RAMP TO THE RAMP TO BEREA ROAD EOPOLD STREET, INTO
	RESTRIC	TED FROM PICKING UP ALONG BEREA ROAD SOUTH AND WEST ST	REET.
	RETURN		
	ROAD, IN ROAD, LE RIGHT IN NUBIAN A PUTNEY I	NONGATE SOUTH TAXI RANK (DURBAN) TO: ENSIMBINI (PUTNEY P TO THE WESTERN FREEWAY, (N3), WESTBOUND LEFT INTO AN OF EFT INTO BRICKFIELD ROAD, RIGHT INTO JAN SMUTS HIGHWAY, LE TO WIGGINS ROAD, LEFT INTO DUNBAR ROAD, RIGHT INTO BOROU AVENUE AND PROCEED TO THE END POINT AT THE INTERSECTION PLACE AND STAFFORD CRESCENT. JOURNEY - FROM VICTORIA STREET TAXI STOP TO STARTING POIN	F-RAMP TO BRICKFIELD FT INTO BELLAIR ROAD, JGH ROAD, RIGHT INTO OF NUBIAN AVENUE AND
12.3		ATO MANOR TO POINT WITHIN PROVINCE OF KZN ONLY. NO PICKIN ENGERS AN ROUTE.	IG UP OR SETTING DOWN

	trans			GAZETTE
	Transport Province of	of KwaZulu-Natal		REGION: ALL
12.4	VIEW ROAD, LEFT IN UMKUBAAN DRIVE, F ROAD, AND PROCEE BELLAIR ROAD, RIGH ROAD, LEFT INTO AN INTO AN OFF-RAMP	DUNBAR ROAD, ALONG DUNB TO SUNDERLAND ROAD, LEF RIGHT INTO RIDGE VIEW ROA D ALONG BELLAIR ROAD TO HT INTO JAN SMUTS HIGHWA I ON-RAMP TO THE WESTERI TO BEREA ROAD NORTH INTO D STREET, INTO CANONGAT	T INTO UMKUBAAN DRIVE, F D, RIGHT INTO BOOTH ROAL THE RANK ON BELLAIR ROA Y, LEFT INTO BRICKFIELD RO N FREEWAY (N3), EASTBOUN O OLD DUTCH ROAD, RIGHT	ETURN ALONG D, LEFT INTO BELLAIR D, AND PROCEED ALONG DAD, LEFT INTO RANDLES ID, ALONG THE N3, LEFT
	WEST STREET, LEFT	C GARDENS ROAD, LEFT INTO INTO FIELD STREET, LEFT IN ON VICTORIA STREET OPPOS	ITO QUEEN STREET, RIGHT	INTO VICTORIA STREET
	MANORS.			
	STREET, LEFT INTO WESTBOUND, LEFT I JAN SMUTS HIGHWA	T ON VICTORIA STREET, RIG LEOPOLD STREET, INTO CAN NTO AN OFF-RAMP TO BRICH Y, LEFT INTO BELLAIR ROAD AR ROAD AND PROCEED TO	ONGATE ROAD INTO THE W (FIELD ROAD, LEFT INTO BR , RIGHT INTO WIGGINS ROAI	ESTERN FREEWAY (N3), ICKFIELD, RIGHT INTO
		RIGHT INTO MOORE ROAD, L CANONGATE ROAD AND PRO		
	WESTBOUND, LEFT I JAN SMUTS HIGHWA RIDGE VIEW ROAD, I UMKUBAAN DRIVE, F	SOUTH TAXI RANK, INTO CAN NTO CANONGATE ROAD, INT Y, LEFT INTO BELLAIR ROAD LEFT INTO SUNDERLAND RO/ RIGHT INTO RIDGE VIEW ROA NO: 70 ON DUNBAR ROAD.	O AN OFF-RAMP TO BRICKF PROCEED LEFT INTO BOOT AD, LEFT INTO UMKUBAAN D	IELD ROAD, RIGHT INTO H ROAD, LEFT INTO RIVE, RETURN ALONG
12.5	0000000			
12.6	FROM RANK NO.70 C BELLAIR ROAD, RIGH ROAD, LEFT INTO AN LEFT INTO AN OFF-R ROAD, RIGHT INTO AN PROCEED TO THE E CANONGATE ROAD S CATO MANOR. INTO OFF-RAMP TO BRICH LEFT INTO BELLAIR I ROAD AND PROCEEN TAXI STOP TO STAR VICTORIA STREET, F STREET, INTO CANO OFF-RAMP TO BRICH LEFT INTO BELLAIR	DUNBAR ROAD) CATO MANO DN DUNBAR ROAD, ALONG DU TI INTO JAN SMUTS HIGHWA ON-RAMP TO THE WESTERI AMP TO BEREA ROAD NORT MARKET ROAD, RIGHT INTO L MARKET ROAD, RIGHT INTO L ND POINT AT CANONGATE SO SOUTH TAXI RANK (DURBAN) CANONGATE ROAD, INTO WE GIELD ROAD, LEFT INTO BRI ROAD, RIGHT INTO WIGGINS D TO RANK NO:70 ON DUNBA (FIELD ROAD, LEFT INTO BRI NGATE ROAD, INTO THE WES (FIELD ROAD, LEFT INTO BRI ROAD, RIGHT INTO WIGGINS A TO RANK NO:70 ON DUNBA	JNBAR ROAD, RIGHT INTO W Y, LEFT INTO BRICKFIELD RO N FREEWAY, (N3), EASTBOUI H, ALONG BEREA ROAD NOF EOPOLD STREET, INTO CAN DUTH TAXI RANK. RETURN J TO STARTING POINT: RANK ESTERN FREEWAY (N3), WES CKFIELD ROAD, RIGHT INTO ROAD, LEFT INTO DUNBAR F R ROAD.RETURN JOURNEY NBAR ROAD) CATO MANOR. RIGHT INTO RUSSEL STREE STERN FREEWAY (N3) WEST CKFIELD ROAD, RIGHT INTO ROAD, LEFT INTO DUNBAR F	AIGGINS ROAD, LEFT INTO DAD, LEFT INTO RANDLES ND, (N3), ALONG THE N3, RTH, INTO OLD DUTCH ONGATE ROAD AND DURNEY - FROM NO:70 (DURBAR ROAD) OTBOUND, LEFT INTO AN JAN SMUTS HIGHWAY, ROAD, ALONG DUNBAR - FROM VICTORIA STREET FROM PICK UP POINT ON I, LEFT INTO LEOPOLD BOUND, LEFT INTO AN JAN SMUTS HIGHWAY,

1) 3)	Applicant: B ID NO. 74102		2) 4)	GAZETTE LGKZNG23-2017-SEP REGION: ALL Gazette Number: LGKZNG23-2017-SEP Applicant Address: 512 HOUSE 8 CHESTERVILLE DURBAN KWA ZULU NATAL KWA-ZULU NATAL KWA-ZULU NATAL 4001
5)		ence Holder: NOT APPLICABLE APPLICABLE	6)	Existing Licence Holder Address: NOT APPLICABLE
7)	Type of app	lication: NEW OPERATING LICENCE	8)	Operating Licence Number: NOTAVAILABLE
9)		e: MINIBUS TAXI	10)	1 X 9-16 (SEATED) + 0 (STANDING)
11)	<u>v</u>	RBAN CENTRAL		
12.1	INTO CH BOOTH F TURN LE INTO ALI STREET, RUSSELI BEHIND FROM W INTO SYI BOOTH F ALONG E	ESTERVILLE EXTENSION1, RETURN ALONG ROAD, LEFT INTO BELLAIR ROAD RIGHT IN FT INTO UMBILO ROAD, TURN RIGHT INTO CE STREET, RIGHT INTO SOLDIER WAY, RIG TURN LEFT INTO ALIWAL STREET, TURN L STREET, TURN LEFT INTO LEOPOLD, LEF THE ENGLISH MARKET TO TOMATO HALL T ARWICK AVENUE (TOMATO HALL TAXI RAN DNEY ROAD, TURN RIGHT INTO FRANCOIS	GDENI TO UM BERE GHT IN EFT II T INT TAXI A IK) TU ROAL NE, IN D, TU	NTO PINE STREET}, TURN RIGHT INTO O MARKET ROAD, RIGHT INTO SERVICE ROAD ND RETURN. IRN LEFT INTO WEST STREET, TURN RIGHT O, LEFT INTO BELLAIR ROAD, RIGHT INTO TO CHESTERVILLE EXTENSION AND RETURN RN LEFT INTO A ROAD LEADING TO
12.2	INWARD ROAD IN BELLAIR TURN LE INTO MA TAXI RAN TURN LE LEFT INT HIGHWA AND PRO TAXI RAN	TO NETLLETON ROAD, INTO WIGGINS ROF ROAD, INTO JAN SMUTS HIGHWAY, TURN FT INTO BEREA ROAD NORTH, PROCEED RKET ROAD OR RIGHT INTO A SRVICE RO/ NK AND RETURN AS FOLLOWS: FROM TOM FT INTO CANONGATE ROAD, PROCEED TH O BRICKFIELD ROAD OFF-RAMP, TURN LE Y, TURN LEFT INTO BELLAIR ROAD, TURN I DCEED ALONG MAHLATHI TO CHESTERVILI NK.	PAD, T LEFT TO OL AD BE ATO H IE WE FT INT RIGHT LE TO	STERN FREEWAY (N3), WESTBOUND, TURN TO BRICKFIELD, TURN RIGHT INTO JAN SMUTS TINTO WIGGINS ROAD, INTOMAHLATHI ROAD WNSHIP AND TO CHESERVILLE EXTENSION 3
12.3	INWARD CHESTEI CHESTEI RIGHT IN MANOR) RETURN FROM TH HOSPITA ROAD IN ROAD, LI	JOURNEY: FROM CHESTERVILLE EXTENSI RVILLE EXTENSION 2 INTO NGWENYA ROA RVILLE EXTENSION 1, RETURN ALONG DEI ITO BELLAIR ROAD TAXI RANK ON BELLAIF HOSPITAL. I. HE TAXI RANK ON BELLAIR ROAD OPPOSIT AL, RIGHT INTO BELLAIR ROAD, LEFT INTO TO CHESTERVILLE EXTENSION RETURN A	ION 3 D , IN NNIS 3 ROA E INK BOOT LONG LE EX	TO DENNIS SHEPSTONE ROAD, INTO SHEPSTONE, TURN RIGHT INTO BOOTH ROAD, D OPPOSITE INKOSI ALBERT LUTHULI (CATO OSI ALBERT LUTHULI (CATO MANOR)

		transport Department: Transport	GAZETTE LGKZNG23-2017-SEP REGION: ALL
	SAUR	Province of KwaZulu-Natal	
12.4		IRBAN TO WESTVILLE PRISON.	
	CANONG	JOURNEY: FROM UNIVERSITY AVENUE TAXI RANK INTO WARWICK A ATE ROAD INTO THE WESTERN FREEWAY (N3), LEFT INTO AN OFF-F TO SPINE ROAD EXTENSION LEADING TO THE WESTVILLE PRISON T	RAMP INTO SPINE ROAD
	RETURN		
	EASTBOL ROAD BE	ESTVILLE PRISON INTO SPINE ROAD LEFT INTO ON RAMP INTO THE JND, INTO OLD DUTCH ROAD, RIGHT INTO MARKET ROAD, RIGHT IN HIND THE ENGLISH MARKET, RIGHT INTO AGAIN INTO SERVICE ROA TAXI RANK.	TO SERVICE STATION `
	IN TERM ASSOCIA ROUTE A 2.1 THE R RECOM 2.2 THAT CENTR ASSOC	ON SPECIFIC TO ROUTE 4 OF SECTION 25(1)(C) THE PERMITS OF MEMBERS OF CHASTERVILLE TION WHO ARE PERMITTED TO OPERATE THE DURBAN PAVILLION/N S AT20/11/2003 ARE AMENDED AS FOLLOWS: ROUTE TO BE USED IS THAT AS GIVEN AS PER THE MENDATION OF ETHEKWINI MUNICIPALITY AND NO PICKING UP OR DROPPING AT THE PAVILLION SHOPPING E OR ON SPINE ROAD,IS PERMITTED UNTIL SUCH TIME AS THE CIATION IS AUTHORIZED TO RANK ON THE PAVILLION PROPERTY E OWNER OF THE PAVILION COMPLEX.	
	2.3 THAT RANK.	THE ASSOCIATION UTILIZES THE UNIVERSITY AVENUE TAXI	
	3. THAT WHEN AS REC	THIS DECISION IS REVIEWABLE BY THE BOARD AT THE STAGE THE ETHEKWINI MUNICIPALITY HAS MADE RECOMMENDATIONS ARI GARDS THE NUMBERS OF VEHICLES NEEDED TO SATIFY THE UTER DEMAND ON THE ROUTE.	E
12.5	MAY BE F IN THE CI STREET, PRAUCOI AFFECTE FORWAR CORNER ON THE F PASSENC BUS RAN PERMITT SUPPLIEI OPERATC THE PICK OF SUCH OFF STRI OCCUPY RANK PEI MUNICIPY RANK PEI MUNICIPY	CONDITIONS: 1. ON THE INWARD JOURNEY TO TOMATO HALL TAXI PICKED UP IN THE CBD AND ON THE RETURN JOURNEY NO PASSEN BD (TAKE CBD BEING BEREA STREET, ALICE STREET, SOLDIERS WA ALIWAL STREET, RUSSEL STREET, LEOPOLD STREET, SYDNEY ROA IS AND LIKE) 2. PICKING UP OF PASSENGERS EN ROUTE IS SUBJEC D TAXI ASSOCIATION AS CONTEMPLATED BY SECTION 88(2) (6) OF J D JOURNEY NO PASSENGERS MAY BE PICKED UP ALONG WIGGINS OF WIGGINS AND NEW DUNBAR ROADS (EGGUMENI) UNTIL REACH RETURN JOURNEY NO PASSENGERS MAY BE SET DOWN ON THE SA GERS MAY ONLY BE PICKED OR SET DOWN AT DESIGNATED TAXI S K OR BUS STOPS MAY NOT BE USED. 5. ENTRY OR RANKING ON PR ED WITHOUT WRITTEN PERMISSION OF THE LANDLORD, A COPY OF D TO THE BOARD. 6. WITHOUT HAVING ENTERED INTO AN AGREEME DRS ON A COMMON ROUTE, AS CONTEMPLATED BY SECTION 88(2) (ING UP OR SETTING DOWN OF PASSENGERS ON SUCH ROUTE IS N AGREEMENT MUST BE SUPPLIED TO THE BOARD. 7. AT RANKS, WH EET, ONLY THE TAXIS THAT CAN BE ACCOMODATED IN THE DEMAR THE RANK, EXCESS VEHICLES MUST HOLD ELSEWHERE AT DESIGN RMITS OR LETTERS OF AUTHORITY MUST BE PRODUCED INRESPEC AL AREAS, IN PARTICULAR MAJORTOWNS AND CITIES AND IN PARTI IAL DESTINATIONS. 9. THE ALLOCATION OF ANY ROUTE OR PORTIC TO THE CONDITION THAT IT HAS BEEN APPROVED AND ALLOCATE CH ROUTE WILL BE INVALID SHOULD IT TRANSPIRE THAT THE ROUT HAS CAUSED CONFLICT DUE TO IT HAVING BEEN APPROVED AND ALLOCATE CH ROUTE WILL BE INVALID SHOULD IT TRANSPIRE THAT THE ROUT HAS CAUSED CONFLICT DUE TO IT HAVING BEEN APPROVED BASE FORMATION SUPPLIED TO THE BOARD OR AS ARESULT OF AN ERR RATING LICENCE MUST BE RETURNED TO THE BOARD FOR CORREI COVERED BY MOTOR VEHICLE INSURANCE ASWELL AS PERSONAL	GERS MAY BE SET DOWN AY, PINE STREET, WEST AD, UMBILO ROAD, T TO AGREEMENT WITH ACT 22 OF 2000.3. ON ROAD FROM THE ING BELLAIR ROAD AND ME STRECH OFROAD. 4. TOPS OR TAXI RANK AND IVATE PROPERTY IS NOT WHICH MUST BE ENT WITH OTHER (B) OF ACT 22 OF 2000, OT PERMITTED. A COPY IETHER ON STREET OR CATED AREA MAY IATED HOLDING AREAS. 8. CT OF ALL RANKS IN CULAR INTER- IN OF A ROUTE IS D IN GOOD FAITH AND TE OR PORTION THERE OF D ON INCORRECT OR OR. IN SUCH INSTANCE CTION.10. THE VEHICLE

		transport Department: Transport Province of KwaZulu-Natal	GAZETTE LGKZNG23-2017-SEP REGION: ALL
12.6	EXTENSIO	IESTERVILLE EXTENSION 3 INTO CHESTERVILLE TOWNSH ON 2 INTO NGWENYA ROAD, INTO DENNIS SHEPSTONE RO ON 1 RETURN ALONG DENNIS SHEPSTONE TURN RIGHT IN ROAD TAXI RANK ON BELLAIR ROAD OPPOSITE INKOSI AL L.	DAD, INTO CHESTERVILLE NTO BOOTH ROAD, RIGHT INTO
	HOSPITA ROAD INT ROAD, LE	E TAXI RANK ON BELLAIR ROAD OPPOSITE INKOSI ALBER L, RIGHT INTO BELLAIR ROAD, LEFT INTO BOOTH ROAD, L TO CHESTERVILLE EXTENSION RETURN ALONG DENNIS S EFT INTO ROAD LEADING TO CHESTERVILLE EXTENSION 2 TO CHESTERVILLE EXTENSION 3 TAXI RANK.	EFT INTO DENNIS SHEPSTONE HEPSTONE ROAD INTO NGWENYA
12.7	FROM CH RANK).	ESTERVILLE TOWNSHIP, CHESTERVILLE EXTENSION 1&2	TO DURBAN (TOMATOHALL TAXI
	INTO DEN ROAD, TU FRANCOI WARWICH STREET) STREET) MARKET	ROUTE: FROM CHESTERVILLE, CHESTERVILLE EXTENSION NIS SHEPSTONE ROAD, INTO CHESTERVILLE EXTENSION 1 JRN RIGHT INTO BOOTH ROAD, LEFT TO BELLAIR ROAD RI S ROAD, TURN LEFT INTO UMBILO ROAD, TURN RIGHT INTO K AVENUE, RIGHT INTO ALICE STREET, RIGHT INTO SOLD OR{ LEFT INTO WEST STREET, TURN LEFT INTO ALIWAL S TURN RIGHT INTO RUSSELL STREET, TURN LEFT INTO LE ROAD RIGHT INTO SERVICE ROAD BEHIND THE ENGLISH I D RETURN AS FOLLOWS.	I, RETURN ALONG DENI SHEPTONE IGHT INTO UMBILO RIGHT INTO TO BEREA ROAD (LEFT INTO IERS' WAY, RIGHT INTO PINE ITREET, TURN LEFT INTO PINE OPOLD STREET, LEFT INTO
	RETURN.		
	INTO SYD BOOTH R ALONG D	ARWICK AVENUE (TOMATO HALL TAXI RANK) TURN LEFT I DNEY ROAD, TURN RIGHT INTO FRANCOIS ROAD, LEFT INT OAD, TURN LEFT INTO DENIS SHEPSTONE INTO CHESTEF ENIS SHEPSTONE ROAD, INTO NGWENYA ROAD, TURN LE RVILLE EXTENSION 2 AND PROCEED TO CHESTERVILLE TO	O BELLAIR ROAD RIGHT INTO RVILLE EXTENSION AND RETURN FT INTO A ROAD LEADING TO
	NB: NO P	ASSENGERS TO BE PICKED ALONG WEST STREET.	

			transport Department: Transport Province of KwaZulu-Natal		GAZETTE LGKZNG23-2017-SEP REGION: ALL	
1)	Ар	plication N	Number: APP0092052	2)	Gazette Number: LGKZNG23-2017-SEP	
3)	ΙD	NO. 68053	S MAKHATHINI 05466084 CHESTERVILLE WESTVILLE TA	4)	Applicant Address: 679 ROAD CHESTERVILLE, DURBAN KWA ZULU NATAL 4091	
5)			ence Holder: NOT APPLICABLE APPLICABLE	6)	Existing Licence Holder Address: NOT APPLICABLE	
7)	Ту	pe of appli	ication: NEW OPERATING LICENCE	8)	Operating Licence Number: NOTAVAILABLE	
9) 11)			: MINIBUS TAXI BAN CENTRAL	10)	1 X 9-16 (SEATED) + 0 (STANDING)	
, 12.1		<u> </u>			NSION 1&2 TO DURBAN (TOMATOHALL TAXI	
	RANK). INWARD ROUTE: FROM CHESTERVILLE, CHESTERVILLE EXTENSION 2, TURN INTO INGWENYA ROAD, INTO DENIS SHEPSTONE ROAD, INTO CHESTERVILLE EXTENSION 1, RETURN ALONG DENI SHEPTONE ROAD, TURN RIGHT INTO BOOTH ROAD, LEFT TO BELLAIR ROAD RIGHT INTO UMBILO RIGHT INTO FRANCOIS ROAD, TURN LEFT INTO UMBILO ROAD, TURN RIGHT INTO BEREA ROAD (LEFT INTO WARWICK AVENUE, RIGHT INTO ALICE STREET, RIGHT INTO SOLDIERS' WAY, RIGHT INTO PINE STREET) OR{ LEFT INTO WEST STREET, TURN LEFT INTO ALIWAL STREET, TURN LEFT INTO PINE STREET) TURN RIGHT INTO RUSSELL STREET, TURN LEFT INTO LEOPOLD STREET, LEFT INTO MARKET ROAD RIGHT INTO SERVICE ROAD BEHIND THE ENGLISH MARKET, TO TOMATO HALL TAXI RANK AND RETURN AS FOLLOWS. RETURN. FROM WARWICK AVENUE (TOMATO HALL TAXI RANK) TURN LEFT INTO WEST STREET, TURN RIGHT INTO SYDNEY ROAD, TURN RIGHT INTO FRANCOIS ROAD, LEFT INTO BELLAIR ROAD RIGHT INTO BOOTH ROAD, TURN LEFT INTO DENIS SHEPSTONE INTO CHESTERVILLE EXTENSION AND RETURN ALONG DENIS SHEPSTONE ROAD, INTO NGWENYA ROAD, TURN LEFT INTO A ROAD LEADING TO					
			ASSENGERS TO BE PICKED ALONG WEST			
12.2	2	FROM CHESTERVILLE EXTENSION 3 INTO CHESTERVILLE TOWNSHIP, INTO CHESTERVILLE EXTENSION 2 INTO NGWENYA ROAD, INTO DENNIS SHEPSTONE ROAD, INTO CHESTERVILLE EXTENSION 1 RETURN ALONG DENNIS SHEPSTONE TURN RIGHT INTO BOOTH ROAD, RIGHT INTO BELLAIR ROAD TAXI RANK ON BELLAIR ROAD OPPOSITE INKOSI ALBERT LUTHULI(CATO MANOR) HOSPITAL.				
	FROM THE TAXI RANK ON BELLAIR ROAD OPPOSITE INKOSI ALBERT LUTHULI (CATO MANOR) HOSPITAL, RIGHT INTO BELLAIR ROAD, LEFT INTO BOOTH ROAD, LEFT INTO DENNIS SHEPSTONE ROAD INTO CHESTERVILLE EXTENSION RETURN ALONG DENNIS SHEPSTONE ROAD INTO NGWENYA ROAD, LEFT INTO ROAD LEADING TO CHESTERVILLE EXTENSION 2 INTO CHESTERVILLE TOWNSHIP THEN INTO CHESTERVILLE EXTENSION 3 TAXI RANK.					



Department: Transport **Province of KwaZulu-Natal**



12.3 GENERAL CONDITIONS:1. ON THE INWARD JOURNEY TO TOMATO HALL TAXI RANK NO PASSENGERS MAY BE PICKED UP IN THE CBD AND ON THE RETURN JOURNEY NO PASSENGERS MAY BE SET DOWN IN THE CBD (TAKE CBD BEING BEREA STREET, ALICE STREET, SOLDIERS WAY, PINE STREET, WEST STREET, ALIWAL STREET, RUSSEL STREET, LEOPOLD STREET, SYDNEY ROAD, UMBILO ROAD PRAUCOIS AND LIKE) 2. PICKING UP OF PASSENGERS EN ROUTE IS SUBJECT TO AGREEMENT WITH AFFECTED TAXI ASSOCIATION AS CONTEMPLATED BY SECTION 88(2) (6) OF ACT 22 OF 2000.3. ON FORWARD JOURNEY NO PASSENGERS MAY BE PICKED UP ALONG WIGGINS ROAD FROM THE CORNER OF WIGGINS AND NEW DUNBAR ROADS (EGGUMENI) UNTIL REACHING BELLAIR ROAD AND ON THE RETURN JOURNEY NO PASSENGERS MAY BE SET DOWN ON THE SAME STRECH OFROAD. 4. PASSENGERS MAY ONLY BE PICKED OR SET DOWN AT DESIGNATED TAXI STOPS OR TAXI RANK AND BUS RANK OR BUS STOPS MAY NOT BE USED. 5. ENTRY OR RANKING ON PRIVATE PROPERTY IS NOT PERMITTED WITHOUT WRITTEN PERMISSION OF THE LANDLORD, A COPY OF WHICH MUST BE SUPPLIED TO THE BOARD. 6. WITHOUT HAVING ENTERED INTO AN AGREEMENT WITH OTHER OPERATORS ON A COMMON ROUTE, AS CONTEMPLATED BY SECTION 88(2) (B) OF ACT 22 OF 2000, THE PICKING UP OR SETTING DOWN OF PASSENGERS ON SUCH ROUTE IS NOT PERMITTED. A COPY OF SUCH AGREEMENT MUST BE SUPPLIED TO THE BOARD. 7. AT RANKS, WHETHER ON STREET OR OFF STREET, ONLY THE TAXIS THAT CAN BE ACCOMODATED IN THE DEMARCATED AREA MAY OCCUPY THE RANK, EXCESS VEHICLES MUST HOLD ELSEWHERE AT DESIGNATED HOLDING AREAS. 8. RANK PERMITS OR LETTERS OF AUTHORITY MUST BE PRODUCED INRESPECT OF ALL RANKS IN MUNICIPAL AREAS, IN PARTICULAR MAJORTOWNS AND CITIES AND IN PARTICULAR INTER-PROVINCIAL DESTINATIONS. 9. THE ALLOCATION OF ANY ROUTE OR PORTION OF A ROUTE IS SUBJECT TO THE CONDITION THAT IT HAS BEEN APPROVED AND ALLOCATED IN GOOD FAITH AND THAT SUCH ROUTE WILL BE INVALID SHOULD IT TRANSPIRE THAT THE ROUTE OR PORTION THERE OF WILL, OR HAS CAUSED CONFLICT DUE TO IT HAVING BEEN APPROVED BASED ON INCORRECT OR FALSE INFORMATION SUPPLIED TO THE BOARD OR AS ARESULT OF AN ERROR. IN SUCH INSTANCE THE OPERATING LICENCE MUST BE RETURNED TO THE BOARD FOR CORRECTION.10. THE VEHICLE MUST BE COVERED BY MOTOR VEHICLE INSURANCE ASWELL AS PERSONAL LIABILITY INSURANCE FROM DURBAN TO WESTVILLE PRISON. 12.4 INWARD JOURNEY: FROM UNIVERSITY AVENUE TAXI RANK INTO WARWICK AVENUE LEFT INTO CANONGATE ROAD INTO THE WESTERN FREEWAY (N3), LEFT INTO AN OFF-RAMP INTO SPINE ROAD RIGHT INTO SPINE ROAD EXTENSION LEADING TO THE WESTVILLE PRISON TAXI RANK. RETURN. FROM WESTVILLE PRISON INTO SPINE ROAD LEFT INTO ON RAMP INTO THE WESTERN FREEWAY (N3) EASTBOUND, INTO OLD DUTCH ROAD, RIGHT INTO MARKET ROAD, RIGHT INTO SERVICE STATION ROAD BEHIND THE ENGLISH MARKET, RIGHT INTO AGAIN INTO SERVICE ROAD INTO UNIVERSITY AVENUE TAXI RANK. CONDITION SPECIFIC TO ROUTE 4 IN TERM OF SECTION 25(1)(C) THE PERMITS OF MEMBERS OF CHASTERVILLE WESTVILLE TAXI ASSOCIATION WHO ARE PERMITTED TO OPERATE THE DURBAN PAVILLION/WESTVILLE PRISON ROUTE AS AT20/11/2003 ARE AMENDED AS FOLLOWS: 2.1 THE ROUTE TO BE USED IS THAT AS GIVEN AS PER THE RECOMMENDATION OF ETHEKWINI MUNICIPALITY AND 2.2 THAT NO PICKING UP OR DROPPING AT THE PAVILLION SHOPPING CENTRE OR ON SPINE ROAD, IS PERMITTED UNTIL SUCH TIME AS THE ASSOCIATION IS AUTHORIZED TO RANK ON THE PAVILLION PROPERTY BY THE OWNER OF THE PAVILION COMPLEX. 2.3 THAT THE ASSOCIATION UTILIZES THE UNIVERSITY AVENUE TAXI RANK. 3. THAT THIS DECISION IS REVIEWABLE BY THE BOARD AT THE STAGE WHEN THE ETHEKWINI MUNICIPALITY HAS MADE RECOMMENDATIONS ARE AS REGARDS THE NUMBERS OF VEHICLES NEEDED TO SATIFY THE COMMUTER DEMAND ON THE ROUTE.

	transport Department: Transport Province of KwaZulu-Natal	GAZETTE LGKZNG23-2017-SEP REGION: ALL
12.5	3 B: FROM CHESTERVILLE EXTENSION 1, 2 & 3 TO INKOSI ALBERT LUTHULI(C	CATO MANOR) HOSPITAL.
	INWARD JOURNEY: FROM CHESTERVILLE EXTENSION 3 INTO CHESTERVILLE CHESTERVILLE EXTENSION 2 INTO NGWENYA ROAD, INTO DENNIS SHEPSTO CHESTERVILLE EXTENSION 1, RETURN ALONG DENNIS SHEPSTONE, TURN R RIGHT INTO BELLAIR ROAD TAXI RANK ON BELLAIR ROAD OPPOSITE INKOSI MANOR) HOSPITAL.	ONE ROAD, INTO RIGHT INTO BOOTH ROAD,
	RETURN. FROM THE TAXI RANK ON BELLAIR ROAD OPPOSITE INKOSI ALBERT LUTHUL HOSPITAL, RIGHT INTO BELLAIR ROAD, LEFT INTO BOOTH ROAD, LEFT INTO ROAD INTO CHESTERVILLE EXTENSION RETURN ALONG DENNIS SHEPSTON ROAD, LEFT INTO ROAD LEADING TO CHESTERVILLE EXTENSION 2 INTO CHE THEN INTO CHESTERVILLE EXTENSION 3 TAXI RANK.	DÈNNIS SHEPSTONE E ROAD INTO NGWENYA
12.6	FROM CHESTERVILLE TO DURBAN	
	INWARD JOURNEY FROM CHERVILLE EXTENSION 3 TO CHESTERVILLE TOWN ROAD INTO NETLLETON ROAD, INTO WIGGINS ROPAD, TURN RIGHT INTO WIG BELLAIR ROAD, INTO JAN SMUTS HIGHWAY, TURN LEFT INTO BRICKFIELD RO TURN LEFT INTO BEREA ROAD NORTH, PROCEED TO OLD DUTCH ROAD, INTI INTO MARKET ROAD OR RIGHT INTO A SRVICE ROAD BEHIND ENGLISH MARK TAXI RANK AND RETURN AS FOLLOWS: FROM TOMATO HALL TAXI RANK INTO TURN LEFT INTO CANONGATE ROAD, PROCEED THE WESTERN FREEWAY (N LEFT INTO BRICKFIELD ROAD OFF-RAMP, TURN LEFT INTO BRICKFIELD, TURN HIGHWAY, TURN LEFT INTO BELLAIR ROAD, TURN RIGHT INTO WIGGINS ROA AND PROCEED ALONG MAHLATHI TO CHESTERVILLE TOWNSHIP AND TO CHI TAXI RANK.	GGINS ROAD, LEFT INTO DAD, TURN LEFT INTO N3 O ALICE STREET (RIGHT KET) INTO TOMATO HALL D WARWICK AVENUE, 3), WESTBOUND, TURN N RIGHT INTO JAN SMUTS D, INTOMAHLATHI ROAD
12.7	FROM CHERSTERVILLE EXTENSION 2, TURN INTO NGWENYA ROAD, INTO DEN INTO CHESTERVILLE EXTENSION1, RETURN ALONG DENNIS SHEPSTONE ROA BOOTH ROAD, LEFT INTO BELLAIR ROAD RIGHT INTO UMBILO ROAD RIGHT IN TURN LEFT INTO UMBILO ROAD, TURN RIGHT INTO BEREA ROAD (LEFT INTO INTO ALICE STREET, RIGHT INTO SOLDIER WAY, RIGHT INTO PINE STREET. O STREET, TURN LEFT INTO ALIWAL STREET, TURN LEFT INTO PINE STREET}, T RUSSELL STREET, TURN LEFT INTO LEOPOLD, LEFT INTO MARKET ROAD, RIG BEHIND THE ENGLISH MARKET TO TOMATO HALL TAXI AND RETURN.	AD, TURN RIGHT INTO NTO FRANCOIS ROAD, WARWICK AVENUE RIGHT R {LEFT INTO WEST URN RIGHT INTO GHT INTO SERVICE ROAD
	INTO SYDNEY ROAD, TURN RIGHT INTO FRANCOIS ROAD, LEFT INTO BELLAIF BOOTH ROAD, TURN LEFT INTO DENNIS SHEPSTONE, INTO CHESTERVILLE E ALONG DENNIS SHEPSTONE, INTO NGWENYA ROAD, TURN LEFT INTO A ROA CHESTERVILLE EXTENSION 2 AND PROCEED TO CHESTERVILLE TOWNSHIP.	XTENSION AND RETURN

	transport Department: Transport Province of KwaZulu-Natal		GAZETTE LGKZNG23-2017-SEP REGION: ALL
1)	Application Number: APP0092060	2)	Gazette Number: LGKZNG23-2017-SEP
3)	Applicant: JV GUMEDE ID NO. 5905100679088 Association: NTUZUMA TAXI ASSOCIATION	4)	Applicant Address: 147 AVOCA HILLS DRIVE AVOCA HILLS, DURBAN KWA ZULU NATAL 4051
5)	Existing Licence Holder: NOT APPLICABLE ID NO. NOT APPLICABLE	6)	Existing Licence Holder Address: NOT APPLICABLE
7)	Type of application: NEW OPERATING LICENCE	8)	Operating Licence Number: NOTAVAILABLE
9) 11)	Vehicle Type: MINIBUS TAXI Region: GREATER NORTH	10)	1 X 9-16 (SEATED) + 0 (STANDING)
12.1	 FROM ITHENDELE DRIVE TAXI RANK NEAR KWAI (S) 1 TO 4 ABOVE INTO NTUZUMA ACESS ROAD I COAST ROAD INTO UMGENI ROAD (PROCEED TO OR RIGHT INTO LEOPOLD STREET STREET RIGH AND PROCEED TO CENTENARY ROAD TAXI RAN FROM ITHENDELE DRIVE TAXI RANK NEAR KWAI INNER CIRCLE ROUTES WITHIN NTUZUMA AS PE (M25) RIGHT INTO THE N2 LEFT INTO INANDA RO NORTH COAST ROAD AND PROCEED TO THE EN FROM THE STATING POINT IN 1.1 ABOVE INTO K INTO INANDA ROAD (M21) OFF RAMP LEFT INTO PROCEED TO THE END POINTS AS IN 1.1 FROM THE STARTING POINT IN 1.1 ABOVE INTO N2 LEFT INTO THE N3 ALONG THE N3 INTO OLD I PROCEED TO CENTENARY ROAD TAXI RANK OR PROCEED TO SOLDIER'S WAY TAXI RANK. FROM THE STARTING POINT IN 1.1 ABOVE INTO ROAD INTO UMGENI ROAD LEFT INTO ARGYLE F RIGHT INTO BAY TERRACE RIGHT INTO STANGE SOLDIER'S WAY RIGHT INTO QUEEN STREET RIC 	RIGHT IN O SOLDIE IT INTO V K. NOZAZA ER ROUT DAD (M2' ID POINT WAMASH UMGENI KWAMAS DUTCH F INTO AL KWAMAS COAD RIG R STREE GHT INTO	TO KWAMASHU HIGHWAY (M25) INTO NORTH R'S WAY AND TO SOLDIER'S WAY TAXI RANK WARWICK AVENUE INTO CENTENARY ROAD SHOPPING CENTRE ALONG ANY OF THE ES 1 TO 4 ABOVE INTO KWAMASHU HIGHWAY I) INTO SEA COW LAKE ROAD RIGHT INTO S AS IN 1.1 ABOVE. IU HIGHWAY (M25 RIGHT INTO THE N2 LEFT ROAD (M19) ALONG UMGENI ROAD AND SHU HIGHWAY RIGHT INTO THE N2 ALONG THE ROAD (LEFT INTO CENTENARY ROAD AND ICE STREET RIGHT INTO SOLDIER'S WAY AND SHU HIGHWAY (M25) INTO NORTH COAST GHU HIGHWAY (M25) INTO NORTH COAST GHU HIGHWAY (M25) INTO NORTH COAST GHT INTO BRICKHILL ROAD INTO POINT ROAD ET LEFT INTO ORDNANCE ROAD LEFT INTO O FIELD STREET AND PROCEED TO SOLDIER'S
10.0	WAY TAXI RANK OR INTO LEOPOLD STREET RIG AND PROCEED TO CENTENARY ROAD TAXI RAN	K.	
12.2	PROM THE STARTING POINT ON ITHENDELE DRI ANY OF THE INNER CIRCLE ROUTES 1 TO 4 WITH LEFT INTO NTUZUMA ACCEDD ROAD RIGHT INTO N2 ALONG THE N2 LEFT INTO INANDA ROAD (M2 JOHNS AVENUE RIGHT INTO OLD MAIN ROAD LE AND PROCEED TO THE END POINT ON HILL STR AND FROM THE STARTING POINT ABOVE ALONG THE ALONG THE N2 INTO THE N3 INTO THE M13 RIGH RIGHT INTO HILL STREET AND PROCEED TO THE AND FROM THE STARTING POINT ABOVE ALONG THE AND FROM THE STARTING POINT ABOVE ALONG THE ROAD (M19) ALONG THE M19 RIGHT INTO OTTO REGENT STREET RIGHT INTO CHELSEA AVENUE ROAD RIGHT INTO OLD MAIN ROAD RIGHT INTO INTO KYALAMI ROAD INTO CIRCUIT ROAD LEFT I INTO ALEXANDER ROAD LEFT INTO OLD MAIN R STREET AND PROCEED TO THE TAXI RANK ON HE	HIN NTU2 O KWAMA 1) OFF R FT INTO EET. E ROUTES T INTO (E END PC E ROUTES VOLEK R E LEFT IN TRAFFO INTO MAI OAD RIG	2000 2000 2000 2000 2000 2000 2000 200

		transport Department: Transport Province of KwaZulu-Natal	GAZETTE LGKZNG23-2017-SEP REGION: ALL
12.3	FROM TH ALONG A LEFT INTO INTO R10	A TO VERULAM IE STARTING POINT (ITHENDELE DRIVE TAXI RANK) NEAR KWANG NY OF THE INNER CIRCLE ROUTES WITHIN NTUZUMA TOWNSHIF O NTUZUMA ACCESS ROAD RIGHT INTO KWAMASHU HIGHWAY (I 2 PASS WHITE HOUSE SHOPPING CENTRE ALONG R102 RIGHT II STREET AND PROCEED TO AN APPROVED TAXI RANK ON IRELA	P ALONG ITHENDELE DRIVE M25) ALONG THE M25 LEFT NTO WICK STREET LEFT INTO
	ALONG TI INTO PHO	ATIVE ROUTE HE SAME ROUTE ABOVE INTO NTUZUMA ACCESS ROAD INTO IN DENIX HIGHWAY LEFT INTO R102 AND PROCEED TO VERULAM AS TION: NO PICKING UP OF PASSENGERS ON PHOENIX HIGHWAY.	S PER THE ABOVE ROUTE.
12.4	FROM TH ALONG A DRIVE LE HIGHWAY INTO TAN RAMP TO PROCEEL	A TO PHOENIX (UMHLANGA) IE STARTING POINT (ITHENDELE DRIVE TAXI RANK)NEAR KWANG NY OF THE INNER CIRCLE ROUTES 1 TO 4 WITHIN NTUZUMA TON IFT INTO NTUZUMA ACCESS ROAD INTO INDUSTRIAL PARK ROAL Y RIGHT INTO INTO M41 LEFT INTO UMHLANGA ROCKS DRIVE INT IAGER WAY RIGHT INTO LAGOON DRIVE RIGHT INTO LIGHT HOU D THE M4 RIGHT INTO ARGYLE ROAD LEFT INTO UMGENI ROAD L D TO THE RANK (S) AS PER ANY OF THE ROUTES (1.1 TO 1.5) ALT LEFT INTO THE N2 RIGHT INTO THE M41 AND PROCEED AS PER	WNSHIP ALONG ITHENDELE D LEFT INTO PHOENIX TO LIGHTHOUSE ROAD LEFT ISE ROAD LEFT INTO AN ON EFT INTO UMGENI ROAD AND FERNATIVE ROUTE ALONG
12.5	ROAD INT ROAD ALO ALONG A FROM CE ALBERT S AND PRO	OLDIER'S WAY TAXI RANK RIGHT INTO FIELD STREET INTO ALBEF TO NORTH COAST ROAD INTO KWAMASHU HIGHWAY (M25) LEFT ONG NTUZUMA ACCESS ROAD RIGHT INTO ITHENDELE DRIVE AI NY OF THE INNER CIRLE ROUTES WITHIN NTUZUMA. ENTENARY ROAD TAXI RANK RIGHT INTO MARKET ROAD LEFT IN STREET INTO UMGENI ROAD INTO NORTH COAST ROAD INTO KW ICEED TO THE END POINT ALONG ROUTES IN 5.1 ABOVE.	INTO NTUZUMA ACCESS ND PROCEED TO NTUZUMA ITO ALICE STREET LEFT INTO VAMASHU HIGHWAY (M25) LEOPOLD STREET INTO
	LEOPOLD	ATE ROAD OR FROM CENTENARY ROAD TAXI RANK RIGHT INTO) STREET INTO CANONGATE ROAD INTO THE WESTERN FREEWA AMASHU HIGHWAY (M25) AND PROCEED TO THE END POINT ALC	AY (N3) INTO THE N2 LEFT
12.6	FROM KW ROAD, IN TO THE R 6.1.1 ALTI FROM KW ROAD, IN UMBHALA INNER CII NEAR BH 6.2. BEST FROM BE PROCEEL ITHENDEI 6.3. KWAN FROM KW HIGHWAY TO ANY C	SHU TO NTUZUMA VAMASHU MAIN TAXI RANK ON MALANDELA ROAD, INTO BHEJAN TO ITHENDELE DRIVE AND PROCEED TO THE INNER CIRCLE RO RANK ON ITHENDELE DRIVE NEAR BHEKUZULU DRIVE. ERNATIVE ROUTE VAMASHU MAIN TAXI RANK ON MALANDELA ROAD, INTO BHEJAN TO UNDIYAZANA GROVE, INTO INGCEBO DRIVE, RIGHT INTO IBH ANE, RIGHT INTO IHOBHE AVENUE, LEFT INTO ITHENDELE DRIVE RCLE ROUTES WITHIN NTUZUMA TAKE-OUT AND TO THE END PO EKUZULU DROVE. 'ER'S TAXI RANK TO NTUZUMA STER'S TAXI RANK, LEFT INTO NTUZUMA ACCESS ROAD, RIGHT D TO ANY OF THE INNER CIRCLE ROUTE(S) 1 TO 4 ABOVE, AND T LE DRIVE AND BHEKUZULU DRIVE TAXI RANK. WASHU CROSSROADS TO NTUZUMA VAMASHU CROSSROADS TO NTUZUMA (M25), LEFT INTO NTUZUMA ACCESS ROAD, RIGHT INTO ITHENI D TO ANY OF THE INNER CIRCLE ROUTE(S) 1 TO 1000000000000000000000000000000000	UTES WITHIN NTUZUMA AND IE ROAD, LEFT INTO NYALA IUCU DRIVE, RIGHT INTO E AND PROCEED TO THE DINT ON ITHENDELE DRIVE INTO ITHENDELE DRIVE AND TO THE END POINT ON DAD, LEFT INTO KWAMASHU DELE DRIVE AND PROCEED

		transport Department: Transport Province of KwaZulu-Natal		GAZETTE LGKZNG23-2017-SEP REGION: ALL
1)	Application	Number: APP0092067	2)	Gazette Number: LGKZNG23-2017-SEP
3)	Applicant: S ID NO. 72011 Association:		4)	Applicant Address: 159 GLEN ROAD MONTCLAIR DURBAN 4004
5)	Existing Lice ID NO. NOT	ence Holder: NOT APPLICABLE APPLICABLE	6)	Existing Licence Holder Address: NOT APPLICABLE
7)	Type of appl	ication: NEW OPERATING LICENCE	8)	Operating Licence Number: NOTAVAILABLE
9)	Vehicle Type	: MINIBUS TAXI	10)	1 X 9-16 (SEATED) + 0 (STANDING)
11)	Region: DUF	RBAN CENTRAL		
12.1	TAXI STC FROM RA BELLAIR ROAD, LE INTO AN ROAD SC STREET I SOLDIER ALTERNA FROM RA FRANCOI GALE STI LEFT INT WEST ST TO THE E	OP) ANK NO.70 ON DURBAR ROAD, ALONG DUN ROAD, RIGHT INTO JAN SMUTS HIGHWAY, EFT INTO AN ONRAMP TO THE WESTERN F OFF-RAMP T BEREA ROAD NORTH, RIGHT DUTH, INTO BEREA ROAD, INTO WEST STRI RIGHT INTO VICTORIA STREET TO THE ENI S 'WAY BUS RANK. ATIVE - ROUTE ANK NO.70 ON DUNBAR ROAD ALONG DUNI IS ROAD, LEFT INTO UMBILO ROAD [RIGHT REET, RIGHT INTO MOORE ROAD, LEFT INTO O CANONGATE ROAD AND PROCEED TO C	IBAR F LEFT REEW INTO EET L D OF I D OF I BAR F INTO CO W/ XANON VTO Q E SOI	ROAD, LEFT INTO BOOTH ROAD INTO BEREA ROAD INTO WEST STREET OR INTO ARWICK AVENUE {ALONG WARWICK AVENUE, NGATE SOUTH TAXI RANK} OR {RIGHT INTO QUEEN STREET, RIGHT INTO VICTORIA STREET LDIERS WAY BUS RANK.

	transport Department: Transport Province of KwaZulu-Natal	GAZETTE LGKZNG23-2017-SEP REGION: ALL
12.2	ENSIMBINI (PUTNEY PLACE) TO DURBAN (VICTORIA STREET TAXI STOP).	
	FROM THE STARTING POINT AT THE INTERSECTION OF NUBIAN AVENUE AND PLACE/STAFFORD CRESCENT, ALONG NUBIAN AVENUE, LEFT INTO BOROUG DUNBAR ROAD, RIGHT INTO WIGGINS ROAD, LEFT INTO BELLAIR ROAD, RIGH HIGHWAY LEFT INTO BRICKFIELD ROAD, LEFT INTO RANDLES ROAD, LEFT IN WESTERN FREEWAY (N3)EASTBOUND, ALONG THE N3, LEFT INTO AN OFF-RA NORTH, RIGHT INTO BOTANIC GARDENS ROAD, LEFT INTO BEREA ROAD SOU INTO WEST STREET, LEFT INTO FIELD STREET, LEFT INTO QUEENS STREET, STREET TO THE END POINT OF VICTORIA STREET OPPOSITE SOLDIER'S WAY	H ROAD, LEFT INTO IT INTO JAN SMUTS TO AN ON-RAMP TO THE AMP TO BEREA ROAD JTH, INTO BEREA ROAD RIGHT INTO VICTORIA
	ALTERNATIVE	
	FROM THE STARTING POINT AT THE INTERSECTION OF NUBIAN AVENUE AN PLACE/STAFFORD CRESCENT, ALONG NUBIAN AVENUE, RIGHT INTO BOROU DUNBAR ROAD, LEFT INTO BOOTH ROAD, INTO FRANCOIS ROAD, LEFT INTO INTO BEREA ROAD INTO WEST STREET OR INTO GALE STREET, RIGHT INTO WARWICK AVENUE {ALONG WARWICK AVENUE, LEFT INTO CANONGATE ROA CANONGATE SOUTH TAXI RANK} OR RIGHT INTO WEST STREET} LEFT INTO F QUEEN STREET, RIGHT INTO VICTORIA STREET TO THE END POINT ON VICTO SOLDIER'S WAY BUS RANK. INWARD JOURNEY - FROM ENSIMBINI (PUTNEY F (CANONGATE SOUTH TAXI RANK)FROM THE STARTING POINT AT THE INTERS AVENUE AND PUTNEY PLACE/STAFFORD CRESCENT, ALONG NUBIAN AVENU ROAD, LEFT INTO DUNBAR ROAD, RIGHT INTO WIGGINS ROAD, LEFT INTO AN WESTERN FREEWAY(N3), EASTBOUND, ALONG THE N3, LEFT INTO AN OFF-R NORTH, INTO OLD DUTCH ROAD, RIGHT INTO MARKET ROAD, RIGHT INTO LE CANONGATE ROAD AND PROCEED TO THE END POINT AT CANONGATE ROAI	GH ROAD, RIGHT INTO UMBILO ROAD (RIGHT MOORE ROAD, LEFT INTO D AND PROCEED TO FIELD STREET, LEFT INTO DRIA STREET OPPOSITE PLACE) TO DURBAN SECTION OF NUBIAN JE, LEFT INTO BOROUGH I ON-RAMP TO THE AMP TO BEREA ROAD OPOLD STREET, INTO
	RESTRICTED FROM PICKING UP ALONG BEREA ROAD SOUTH AND WEST STR	REET.
	RETURN	
	FROM CANONGATE SOUTH TAXI RANK (DURBAN) TO: ENSIMBINI (PUTNEY PL ROAD, INTO THE WESTERN FREEWAY, (N3), WESTBOUND LEFT INTO AN OFF- ROAD, LEFT INTO BRICKFIELD ROAD, RIGHT INTO JAN SMUTS HIGHWAY, LEF RIGHT INTO WIGGINS ROAD, LEFT INTO DUNBAR ROAD, RIGHT INTO BOROUC NUBIAN AVENUE AND PROCEED TO THE END POINT AT THE INTERSECTION O PUTNEY PLACE AND STAFFORD CRESCENT. RETURN JOURNEY - FROM VICTORIA STREET TAXI STOP TO STARTING POIN	RAMP TO BRICKFIELD T INTO BELLAIR ROAD, GH ROAD, RIGHT INTO DF NUBIAN AVENUE AND
12.3	FROM CATO MANOR TO POINT WITHIN PROVINCE OF KZN ONLY. NO PICKING OF PASSENGERS AN ROUTE.	G UP OR SETTING DOWN

	bepartment: Transport Province of K		GAZETTE LGKZNG23-2017-SEP REGION: ALL
12.4	VIEW ROAD, LEFT INTO UMKUBAAN DRIVE, RIG ROAD, AND PROCEED A BELLAIR ROAD, RIGHT ROAD, LEFT INTO AN O INTO AN OFF-RAMP TO	D SUNDERLAND ROAD, LEFT INTO GHT INTO RIDGE VIEW ROAD, RIGH ALONG BELLAIR ROAD TO THE RA INTO JAN SMUTS HIGHWAY, LEFT DN-RAMP TO THE WESTERN FREEN	D, CROSS OVER BOOTH ROAD, INTO RIDGE UMKUBAAN DRIVE, RETURN ALONG T INTO BOOTH ROAD, LEFT INTO BELLAIR NK ON BELLAIR ROAD, AND PROCEED ALONG INTO BRICKFIELD ROAD, LEFT INTO RANDLES WAY (N3), EASTBOUND, ALONG THE N3, LEFT DUTCH ROAD, RIGHT INTO MARKET STREET, H TAXI RANK.
	WEST STREET, LEFT IN	NTO FIELD STREET, LEFT INTO QUI	A ROAD SOUTH, INTO BEREA ROAD, INTO EEN STREET, RIGHT INTO VICTORIA STREET DIERS WAY BUS RANK AND RETURN AS PER
	MANORS. FROM PICK UP POINT C STREET, LEFT INTO LEC WESTBOUND, LEFT INT JAN SMUTS HIGHWAY, ROAD, ALONG DUNBAR	ON VICTORIA STREET, RIGHT INTO OPOLD STREET, INTO CANONGAT TO AN OFF-RAMP TO BRICKFIELD F LEFT INTO BELLAIR ROAD, RIGHT R ROAD AND PROCEED TO RANK N IGHT INTO MOORE ROAD, LEFT INTO	T: RANK NO: 70 (DUNBAR ROAD) CATO QUEEN STREET, RIGHT INTO RUSSEL E ROAD INTO THE WESTERN FREEWAY (N3), ROAD, LEFT INTO BRICKFIELD, RIGHT INTO INTO WIGGINS ROAD, LEFT INTO DUNBAR IO: 70 DUNBAR. TO WARWICK AVENUE, [ALONG WARWICK TO CANONGATE SOUTH TAXI RANK] AND
	WESTBOUND, LEFT INT JAN SMUTS HIGHWAY, RIDGE VIEW ROAD, LEF UMKUBAAN DRIVE, RIG	TO CANONGATE ROAD, INTO AN O LEFT INTO BELLAIR ROAD PROCE FT INTO SUNDERLAND ROAD, LEF	E ROAD, INTO WESTERN FREEWAY N3, FF-RAMP TO BRICKFIELD ROAD, RIGHT INTO ED LEFT INTO BOOTH ROAD, LEFT INTO T INTO UMKUBAAN DRIVE, RETURN ALONG DSS BOOTH ROAD INTO DUNBAR ROAD AND
12.5	FROM RANK NO.70 (DL FROM RANK NO.70 ON BELLAIR ROAD, RIGHT ROAD, LEFT INTO AN O LEFT INTO AN OFF-RAM ROAD, RIGHT INTO MAF PROCEED TO THE END CANONGATE ROAD SO CATO MANOR. INTO CA OFF-RAMP TO BRICKFII LEFT INTO BELLAIR RO ROAD AND PROCEED T TAXI STOP TO STARTIN VICTORIA STREET, RIG STREET, INTO CANONG OFF-RAMP TO BRICKFII LEFT INTO BELLAIR RO	JNBAR ROAD) CATO MANOR TO D DUNBAR ROAD, ALONG DUNBAR R INTO JAN SMUTS HIGHWAY, LEFT DN-RAMP TO THE WESTERN FREE MP TO BEREA ROAD NORTH, ALON RKET ROAD, RIGHT INTO LEOPOLI D POINT AT CANONGATE SOUTH TA DUTH TAXI RANK (DURBAN) TO STA ANONGATE ROAD, INTO WESTERN IELD ROAD, LEFT INTO BRICKFIELD DAD, RIGHT INTO WIGGINS ROAD, I TO RANK NO:70 ON DUNBAR ROAD NG POINT: RANK NO:70 (DUNBAR BHT INTO QUEEN STREET, RIGHT II GATE ROAD, INTO THE WESTERN F IELD ROAD, LEFT INTO BRICKFIELD	JRBAN (CANONGATE SOUTH TAXI RANK) ROAD, RIGHT INTO WIGGINS ROAD, LEFT INTO INTO BRICKFIELD ROAD, LEFT INTO RANDLES WAY, (N3), EASTBOUND, (N3), ALONG THE N3, IG BEREA ROAD NORTH, INTO OLD DUTCH D STREET, INTO CANONGATE ROAD AND AXI RANK. RETURN JOURNEY - FROM RTING POINT: RANK NO:70 (DURBAR ROAD) FREEWAY (N3), WESTBOUND, LEFT INTO AN D ROAD, RIGHT INTO JAN SMUTS HIGHWAY, LEFT INTO DUNBAR ROAD, ALONG DUNBAR RETURN JOURNEY - FROM VICTORIA STREET COAD) CATO MANOR.FROM PICK UP POINT ON NTO RUSSEL STREET, LEFT INTO LEOPOLD FREEWAY (N3) WESTBOUND, LEFT INTO AN D ROAD, RIGHT INTO JAN SMUTS HIGHWAY, LEFT INTO DUNBAR ROAD, ALONG DUNBAR

			transport Department: Transport Province of KwaZu	lu-Natal			GAZETTE LGKZNG23-2017-SEP REGION: ALL
1)	Applic	ation N	lumber: APP009206	8	2)	Gazette Number: LGK	ZNG23-2017-SEP
3)	ID NO	. 82020	_ NGCOBO 56209087 CATOR-MANOR TA	XI ASSOCIATION	4)	Applicant Address: 4902 BOROUGH ROA MAYVILLE DURBAN KWA-ZULU NATAL 4091	D
5)			nce Holder: NOT AF APPLICABLE	PPLICABLE	6)	Existing Licence Hold NOT APPLICABLE	der Address:
7)	Туре	of appli	cation: NEW OPER	ATING LICENCE	8)	Operating Licence Nu	Imber: NOTAVAILABLE
9)	Vehic	е Туре	: MINIBUS TAXI		10)	1 X 9-16 (SEATED) + () (STANDING)
11)	Regio	n: DUR	BAN CENTRAL				
12.1		VARD . XI STO		ANK NO. 70 (DURBA	AR ROAD)	CATO MANOR TO DUF	RBAN (VICTORIA STREET
	BE RC IN1 RC ST	LLAIR F AD, LE O AN (AD SO REET F	ROAD, RIGHT INTO FT INTO AN ONRAM DFF-RAMP T BEREA UTH, INTO BEREA F	JAN SMUTS HIGHW MP TO THE WESTER NROAD NORTH, RIG ROAD, INTO WEST	VAY, LEFT RN FREEW GHT INTO I STREET LE	INTO BRICKFIELD RO (AY (N3), EASTBOUND BOTANIC GARDENS R	GGINS ROAD, LEFT INTO AD, LEFT INTO RANDLES , ALONG THE N3, LEFT OAD, LEFT INTO BEREA ET LEFT INTO QUEENS TREET OPPOSITE
	FR FR GA LE WE	OM RA ANCOI LE STF FT INT(ST STI	S ROAD, LEFT INTC REET, RIGHT INTO M D CANONGATE ROA REET}] - LEFT INTO	UMBILO ROAD [RI MOORE ROAD, LEF AD AND PROCEED FIELD STREET, LE	GHT INTO T INTO WA TO CANON FT INTO Q	RWICK AVENUE {ALO	EST STREET OR INTO NG WARWICK AVENUE, ANK} OR {RIGHT INTO INTO VICTORIA STREET
	RE	STRIC	FED FROM PICKING	UP ALONG BEREA	NROAD SC	UTH AND WEST STRE	ET

	transport Department: Transport Province of KwaZulu-Natal	GAZETTE LGKZNG23-2017-SEP REGION: ALL
12.2	ENSIMBINI (PUTNEY PLACE) TO DURBAN (VICTORIA STREET TAXI STOP).	
	FROM THE STARTING POINT AT THE INTERSECTION OF NUBIAN AVENUE AN PLACE/STAFFORD CRESCENT, ALONG NUBIAN AVENUE, LEFT INTO BOROUG DUNBAR ROAD, RIGHT INTO WIGGINS ROAD, LEFT INTO BELLAIR ROAD, RIG HIGHWAY LEFT INTO BRICKFIELD ROAD, LEFT INTO RANDLES ROAD, LEFT II WESTERN FREEWAY (N3)EASTBOUND, ALONG THE N3, LEFT INTO AN OFF-R NORTH, RIGHT INTO BOTANIC GARDENS ROAD, LEFT INTO BEREA ROAD SO INTO WEST STREET, LEFT INTO FIELD STREET, LEFT INTO QUEENS STREET STREET TO THE END POINT OF VICTORIA STREET OPPOSITE SOLDIER'S WA	GH ROAD, LEFT INTO HT INTO JAN SMUTS NTO AN ON-RAMP TO THE AMP TO BEREA ROAD DUTH, INTO BEREA ROAD , RIGHT INTO VICTORIA
	ALTERNATIVE	
	FROM THE STARTING POINT AT THE INTERSECTION OF NUBIAN AVENUE AN PLACE/STAFFORD CRESCENT, ALONG NUBIAN AVENUE, RIGHT INTO BOROU DUNBAR ROAD, LEFT INTO BOOTH ROAD, INTO FRANCOIS ROAD, LEFT INTO INTO BEREA ROAD INTO WEST STREET OR INTO GALE STREET, RIGHT INTO WARWICK AVENUE {ALONG WARWICK AVENUE, LEFT INTO CANONGATE RO CANONGATE SOUTH TAXI RANK} OR RIGHT INTO WEST STREET} LEFT INTO QUEEN STREET, RIGHT INTO VICTORIA STREET TO THE END POINT ON VICT SOLDIER'S WAY BUS RANK. INWARD JOURNEY - FROM ENSIMBINI (PUTNEY (CANONGATE SOUTH TAXI RANK)FROM THE STARTING POINT AT THE INTEF AVENUE AND PUTNEY PLACE/STAFFORD CRESCENT, ALONG NUBIAN AVEN ROAD, LEFT INTO DUNBAR ROAD, RIGHT INTO WIGGINS ROAD, LEFT INTO AN OFF-F NORTH, INTO OLD DUTCH ROAD, RIGHT INTO MARKET ROAD, RIGHT INTO LI CANONGATE ROAD AND PROCEED TO THE END POINT AT CANONGATE ROAD	JGH ROAD, RIGHT INTO UMBILO ROAD (RIGHT MOORE ROAD, LEFT INTO AD AND PROCEED TO FIELD STREET, LEFT INTO ORIA STREET OPPOSITE PLACE) TO DURBAN SECTION OF NUBIAN IUE, LEFT INTO BOROUGH N ON-RAMP TO THE RAMP TO BEREA ROAD EOPOLD STREET, INTO
	RESTRICTED FROM PICKING UP ALONG BEREA ROAD SOUTH AND WEST ST	REET.
	RETURN	
	FROM CANONGATE SOUTH TAXI RANK (DURBAN) TO: ENSIMBINI (PUTNEY P ROAD, INTO THE WESTERN FREEWAY, (N3), WESTBOUND LEFT INTO AN OFF ROAD, LEFT INTO BRICKFIELD ROAD, RIGHT INTO JAN SMUTS HIGHWAY, LE RIGHT INTO WIGGINS ROAD, LEFT INTO DUNBAR ROAD, RIGHT INTO BOROU NUBIAN AVENUE AND PROCEED TO THE END POINT AT THE INTERSECTION PUTNEY PLACE AND STAFFORD CRESCENT. RETURN JOURNEY - FROM VICTORIA STREET TAXI STOP TO STARTING POIN	F-RAMP TO BRICKFIELD FT INTO BELLAIR ROAD, IGH ROAD, RIGHT INTO OF NUBIAN AVENUE AND
12.3	FROM CATO MANOR TO POINT WITHIN PROVINCE OF KZN ONLY. NO PICKIN OF PASSENGERS AN ROUTE.	G UP OR SETTING DOWN

	transport Department: Transport	GAZETTE LGKZNG23-2017-SEP
and a state	Province of KwaZulu-Natal	REGION: ALL
12.4	FROM RANK NO.70 DUNBAR ROAD, ALONG DUNBAR ROAD, CROSS OV VIEW ROAD, LEFT INTO SUNDERLAND ROAD, LEFT INTO UMKUBAAN D UMKUBAAN DRIVE, RIGHT INTO RIDGE VIEW ROAD, RIGHT INTO BOOT ROAD, AND PROCEED ALONG BELLAIR ROAD TO THE RANK ON BELLA BELLAIR ROAD, RIGHT INTO JAN SMUTS HIGHWAY, LEFT INTO BRICK ROAD, LEFT INTO AN ON-RAMP TO THE WESTERN FREEWAY (N3), EA INTO AN OFF-RAMP TO BEREA ROAD NORTH INTO OLD DUTCH ROAD RIGHT INTO LEOPOLD STREET, INTO CANONGATE SOUTH TAXI RANK	DRIVE, RETURN ALONG TH ROAD, LEFT INTO BELLAIR AIR ROAD, AND PROCEED ALONG FIELD ROAD, LEFT INTO RANDLES STBOUND, ALONG THE N3, LEFT , RIGHT INTO MARKET STREET,
	ALTERNATIVE RIGHT INTO BOTANIC GARDENS ROAD, LEFT INTO BEREA ROAD SOU WEST STREET, LEFT INTO FIELD STREET, LEFT INTO QUEEN STREET TO THE END POINT ON VICTORIA STREET OPPOSITE SOLDIERS WAY 4.2 OR 4.4	, RIGHT INTO VICTORIA STREET
	RETURN FROM VICTORIA STREET TAXI STOP TO STARTING POINT: RANK NO: 7 MANORS.	, , ,
	FROM PICK UP POINT ON VICTORIA STREET, RIGHT INTO QUEEN STR STREET, LEFT INTO LEOPOLD STREET, INTO CANONGATE ROAD INTO WESTBOUND, LEFT INTO AN OFF-RAMP TO BRICKFIELD ROAD, LEFT I JAN SMUTS HIGHWAY, LEFT INTO BELLAIR ROAD, RIGHT INTO WIGGII ROAD, ALONG DUNBAR ROAD AND PROCEED TO RANK NO: 70 DUNBA	O THE WESTERN FREEWAY (N3), INTO BRICKFIELD, RIGHT INTO NS ROAD, LEFT INTO DUNBAR
	INTO GALE STREET, RIGHT INTO MOORE ROAD, LEFT INTO WARWICK AVENUE, LEFT INTO CANONGATE ROAD AND PROCEED TO CANONGA RETURN AS PER 4.2	
	FROM CANONGATE SOUTH TAXI RANK, INTO CANONGATE ROAD, INT WESTBOUND, LEFT INTO CANONGATE ROAD, INTO AN OFF-RAMP TO JAN SMUTS HIGHWAY, LEFT INTO BELLAIR ROAD PROCEED LEFT INT RIDGE VIEW ROAD, LEFT INTO SUNDERLAND ROAD, LEFT INTO UMKL UMKUBAAN DRIVE, RIGHT INTO RIDGE VIEW ROAD, ACROSS BOOTH I PROCEED TO RANK NO: 70 ON DUNBAR ROAD.	BRICKFIELD ROAD, RIGHT INTO O BOOTH ROAD, LEFT INTO JBAAN DRIVE, RETURN ALONG
12.5	FROM RANK NO.70 (DUNBAR ROAD) CATO MANOR TO DURBAN (CAN FROM RANK NO.70 ON DUNBAR ROAD, ALONG DUNBAR ROAD, RIGHT BELLAIR ROAD, RIGHT INTO JAN SMUTS HIGHWAY, LEFT INTO BRICKI ROAD, LEFT INTO AN ON-RAMP TO THE WESTERN FREEWAY, (N3), EA LEFT INTO AN OFF-RAMP TO BEREA ROAD NORTH, ALONG BEREA RO ROAD, RIGHT INTO MARKET ROAD, RIGHT INTO LEOPOLD STREET, IN PROCEED TO THE END POINT AT CANONGATE SOUTH TAXI RANK. RE CANONGATE ROAD SOUTH TAXI RANK (DURBAN) TO STARTING POIN CATO MANOR. INTO CANONGATE ROAD, INTO WESTERN FREEWAY (N OFF-RAMP TO BRICKFIELD ROAD, LEFT INTO BRICKFIELD ROAD, RIGH LEFT INTO BELLAIR ROAD, RIGHT INTO WIGGINS ROAD, LEFT INTO DU ROAD AND PROCEED TO RANK NO:70 ON DUNBAR ROAD. RETURN JO TAXI STOP TO STARTING POINT: RANK NO:70 (DUNBAR ROAD) CATO I VICTORIA STREET, RIGHT INTO QUEEN STREET, RIGHT INTO RUSSEL STREET, INTO CANONGATE ROAD, ILFT INTO BRICKFIELD ROAD, RIGH LEFT INTO BELLAIR ROAD, RIGHT INTO WIGGINS ROAD, LEFT INTO RUSSEL STREET, RIGHT INTO QUEEN STREET, RIGHT INTO RUSSEL STREET, INTO CANONGATE ROAD, ILFT INTO BRICKFIELD ROAD, RIGH LEFT INTO BELLAIR ROAD, RIGHT INTO WIGGINS ROAD, LEFT INTO RUSSEL STREET, INTO CANONGATE ROAD, ILFT INTO BRICKFIELD ROAD, RIGH LEFT INTO BELLAIR ROAD, RIGHT INTO WIGGINS ROAD, LEFT INTO DU ROAD AND PROCEED TO RANK NO:70 ON DUNBAR ROAD.	I INTO WIGGINS ROAD, LEFT INTO FIELD ROAD, LEFT INTO RANDLES ASTBOUND, (N3), ALONG THE N3, DAD NORTH, INTO OLD DUTCH ITO CANONGATE ROAD AND ETURN JOURNEY - FROM T: RANK NO:70 (DURBAR ROAD) N3), WESTBOUND, LEFT INTO AN HT INTO JAN SMUTS HIGHWAY, UNBAR ROAD, ALONG DUNBAR URNEY - FROM VICTORIA STREET MANOR.FROM PICK UP POINT ON L STREET, LEFT INTO LEOPOLD 3) WESTBOUND, LEFT INTO AN HT INTO JAN SMUTS HIGHWAY,

			transport Department: Transport Province of KwaZulu-Natal		GAZETTE LGKZNG23-2017-SEP REGION: ALL	
1) 3)	Ap ID As	plicant: SI NO. 78080	KWA-MASHU TAXI OWNERS	2) 4)	Gazette Number: LGKZNG23-2017-SEP Applicant Address: P O BOX 1012 NTUZUMA KWAZULU NATAL	
5)			nce Holder: NOT APPLICABLE APPLICABLE	6)	4360 Existing Licence Holder Address: NOT APPLICABLE	
7)	Ту	pe of appli	cation: NEW OPERATING LICENCE	8)	Operating Licence Number: NOTAVAILABLE	
9)	Ve	hicle Type	: MINIBUS TAXI	10)	1 X 9-16 (SEATED) + 0 (STANDING)	
11)	Re	gion: GRE	ATER NORTH			
12.1		RIGHT IN BEREA RO	TO N2, INTO WESTERN FREEWAY (N3) ALC	NG T CE ST	REET, RIGHT INTO GREY STREET, LEFT INTO	
		FROM CO		STRE	ET, RIGHT INTO PINE STREET, TO WESTERN	
		LEOPOLD			WAY TAXI RANK, TO FIELD STREET, LEFT INTO ERN FREEWAY (N3), INTO N2, INANDA ROAD	
12.2		2. FROM I	WAMASHU SECTIONS C, D& B, K & J & L &	M TC	D DURBAN.	
		2.1. C, D	& B.			
		LEFT INTO WESTERN ALICE STI	O MALANDELA ROAD, INTO INANDA ROAD N FREEWAY (N3) ALONG WESTERN FREEW	INTO VAY (N	SIPINGO ROAD, LEFT TO UMANZIMTOTI ROAD, DINANDA HIGHWAY, RIGHT INTO N2, INTO N3), LEFT TO BEREA ROAD, OLD DUTCH ROAD, OMMERCIAL, LEFT INTO FIELD STREET TO	
		ALTERNA	TIVELY.			
		FROM CO	MMERCIAL ROAD, RIGHT GARDNER STRE /.	ET, R	IGHT INTO PINE STREET INTO WESTERN	
		ALTERNA	TIVELY.			
		MALANDE	ELA ROAD, M25, N2, INTO WESTERN FREE	VAY (N3).	
		2.2 K & J				
		NKONJANE ROAD, LEFT INTO SAGWACA ROAD, RIGHT INTO PHOTHWE ROAD, RIGHT INTO MPANGELE ROAD, LEFT INTO MCAKA ROAD, LEFT INTO MKHIWANE ROAD, RIGHT INTO NYALA ROAD, INTO UNDLONDLO ROAD,RIGHT INTO MALANDELA ROAD, INANDA ROAD, INTO INANDA HIGHWAY,RIGHT INTO N2 INTO WESTERN FREEWAY (N3) EAST BOUND, ALONG TO WESTERN FREEWAY (N3) LEFT TO BEREA ROAD NORTH, INTO OLD DUTCH ROAD, ALICE STREET, RIGHTINTO GREY STREET, LEFT INTO COMMERCIAL,LEFT INTO FIELD STREET, TO SOLDIER'S WAY TAXI RANK.				
		ALTERNATIVELY.				
			DMMERCIAL ROAD, RIGHT INTO GARNER S N FREEWAY.	STREE	ET, AND RIGHT INTO PINE STREET TO	
		ALTERNA	TIVELY.			

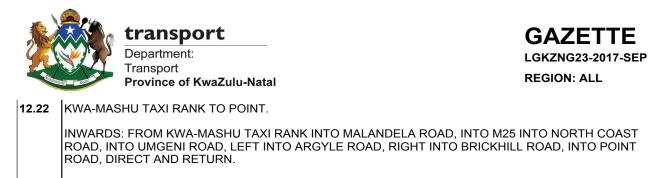
		transport Department: Transport Province of KwaZulu-Natal		GAZETTE LGKZNG23-2017-SEP REGION: ALL
	MALANDE	ELA ROAD, M25, N2 INTO WES	STERN FREEWAY (N3).	
	2.3 L & M.			
	ROAD, RI INANDA F ALONG TO STREET,	GHT INTO ZULU ROAD, LEFT ROAD, INTO INANDA HIGHWA' O WESTERNFREEWAY (N3), L	E ROAD, LEFT INTO NDLONDLO ROAL INTO NTOMBELA ROAD, RIGHT INTO Y, RIGHT INTO N2 INTO WESTERN FRI EFT TO BEREA ROAD NORTH, INTO C EFT INTO COMMERCIAL, LEFT INTO F	MALANDELA ROAD, INTO EEWAY (N3) EAST BOUND, DLD DUTCH ROAD, ALICE
	ALTERNA	TIVELY.		
	FROM CC FREEWA	-	O GARDNER STREET, RIGHT INTO PI	NE STREET TO WESTERN
	ALTERNA	TIVELY.		
	MALANDE	ela road, M25, N2, Into We	STERN FREEWAY (N3).	
	ALTERNA	TIVELY.		
	ROAD, IN INANDA F ALONG TO STREET,	TO MKHWANAZI ROAD, LEFT ROAD, INTO INANDA HIGHWA O WESTERN FREEWAY (N3),	MDONI ROAD, NYALA INTO MBONDW INTO MLANGENI ROAD, LEFT INTO N Y, RIGHT INTO N2 INTO WESTERN FRI LEFT TO BEREA ROAD NORTH, INTO (EFT INTO COMMERCIAL, LEFT INTO F	FOMBELA ROAD INTO EEWAY (N3) EAST BOUND, DLD DUTCH ROAD, ALICE
	ALTERNA	TIVELY.		
	FROM CC	,	O GARDNER STREET, RIGHT INTO PI	NE STREET TO WESTERN
12.3	DESIGN STOPS. 2. ENTRY THE WF BE SUP 3. WITHO ON A CO 22 OF 2 SUCH R SUPPLII 4. A RANK CAN BE RANK. E 5. RANK F RESPEC TOWNS DESTIN 6. THE AL TO THE IN GOO TRANSF CAUSEL INCORF RESULT MUST B	NGERS MAY BE PICKED UP A IATED TAXI RANKS OR TAXI S OR RANKING ON PRIVATE PI RITTEN PERMISSION OF THE PLIED TO THE BOARD. UT HAVING ENTERED INTO A DMMON ROUTE AS CONTEMP 000, THE PICKING UP OR SET 000, THE PICKING UP OR SET COUTE IS NOT PERMITTED. A ED TO THE BOARD. (S,WHETHER ON-STREET OR ACCOMODATED IN THE DEM EXCESS VEHICLES MUST HOI PERMITS OR LETTERS OF AU CT OF ALL RANKS IN MUNICIF AND CITIES AND IN PARTICL ATIONS. LOCATION OF ANY ROUTE O CONDITION THAT IT HAS BEI D FAITH AND THAT SUCH RO PIRE THAT THE ROUTE OR PC C CONFLICT DUE TO IT HAVIN RECT OR FALSE INFORMATIO OF AN ERRORS. IN SUCH IN E RETURNED TO THE BOARD	STOPS, WHICH SHALL EXCLUDE BUS ROPERTY IS NOT PERMITED WITHOU LANDLORD, A COPY OF WHICH MUST N AGREEMENT WITH OTHER OPERAT PLATED BY SECTION 88(2)(B)OF ACT TING DOWN OF PASSENGERS ON COPY OF SUCH AGREEMENT MUST E COFF-STREET,ONLY THE TAXIS THAT IARCATED AREA MAY OCCUPY THE LD ELSEWHERE. THORITY MUST BE PRODUCED IN PAL AREA, IN PARTICULAR MAJOR JLAR INTER-PROVINCIAL R PORTION OF A ROUTE IS SUBJECT EN APPROVED AND AND ALLOCCATE UTE WILL BE INVALID SHOULD IT DRTION THEREOF WILL, OR HAS IG BEEN APPROVED BASED ON N SUPPLIED TO THE BOARD OR AS A STANCE THE OPERATING LICENCE	TORS BE
		HICLE MUST BE COVERED B S PERSONAL LIABILITY INSU		

	transport Department: Transport Province of KwaZulu-Natal	GAZETTE LGKZNG23-2017-SEP REGION: ALL
12.4	SIBISI ROAD, RIGHT INTO NYALA ROAD, RIG RIGHT INTO M25 ON-RAMP AND PROCEED T	D BHEJANE ROAD, ALONG BHEJANE ROAD, LEFT INTO HT INTO BHUNGEZI ROAD, RIGHT INTO NTUZUMA ACCESS, O BESTER'S TAXI RANK. * ALONG MALANDELA ROAD, LEFT AD, LEFT INTO NTOMBELA ROAD, LEFT INTO MALANDELA KI RANK.
	MALANDELA ROAD, INTO INANDA ROAD, RIG	LONG ANY OF THE ROUTES ABOVE INTO AND ALONG GHT INTO N2, RIGHT INTO M19, ALONG THE M19, INTO ST O (M31), LEFT INTO CROMPTON ROAD, RIGHT INTO HILL
12.5	ALONG MALANDELA ROAD, RIGHT INTO M2 ALONG THE M41, RIGHT INTO WICK STREE	J TO APPROVED TAXI RANK IN STANGER VIA VERULAM 5, LEFT INTO THE N2, ALONG THE N2, LEFT INTO M41, 7, LEFT INTO IRELAND STREET, RIGHT INTO WICK STREET, PROCEED ALONG R102 TO STANGER DIRECT AND RETURN.
12.6		HIGHWAY, RIGHT INTO THE M19, ALONG M19, LEFT INTO GHT INTO OLD MAIN ROAD (M31), LEFT INTO CROMPTON DCEED TO THE TAXI RANK IN HILL STREET.
12.7	DRIVE, LEFT INTO PHOENIX HIGHWAY, LEFT LEFT INTO IRELAND STREET, RIGHT INTO M R102, ALONG R102, RIGHT INTO NORTHERN INDUSTRIAL PARK ROAD, INTO NTUZUMA A	ELA ROAD, INTO HUNSLET ROAD, RIGTHT INTO ABERDARE TINTO R102, ALONG R102, RIGHT INTO WICKS STREET, OSS STREET, RIGHT INTO WICKS STREET, LEFT INTO DRIVE, RIGHT INTO PHOENIX HIGHWAY, RIGHT INTO CCESS ROAD, LEFT INTO BHUNGEZI ROAD, LEFT INTO ROCEED OT THE RANK ON MALANDELA ROAD AT
12.8		DELA ROAD, INTO M25 INTO NORTH COAST ROAD, INTO RIGHT INTO BRICKHILL ROAD, INTO POINT ROAD, DIRECT
	FROM POINT ROAD, RIGHT INTO BAYTERRA ROAD, INTO UMGENI ROAD, INTO MALANDE	CE ROAD, RIGHT INTO STANGER STREET, INTO ARGYLE LA ROAD, INTO KWAMASHU TAXI RANK.
12.9	UBUBANE ROAD, LEFT INTO ISIHLABELELO RIGHT INTO PHEPHELO ROAD, RIGHT INTO SIKHINDI ROAD BACK INTO ISIHLABELELO F	TAXI RANK (UMSUNDUZI ROAD) INTO AMANZIMTOTI ROAD, ROAD, LEFT INTO SIKHINDI ROAD, LEFT INTO GIYA ROAD, MQHINO ROAD, RIGHT INTO THABATHA ROAD, RIGHT INTO OAD, VIA UMBANDO ROAD, INTO SIGWEGWE ROAD, INTO NK (UMSUNDUZI RANK) AND BACK WITH THE SAME ROUTE
12.10	(H) CROSSROADS TAXI RANK TO KWAMASH	U STATION VIA C & D.
		VIA MALANDELA ROAD, INTO UBUBANE ROAD, RIGHT ROAD, RIGHT INTO AMANZIMTOTI ROAD, RIGHT INTO THE SAME ROUTE.
	NTOMBELA ROAD, RIGHT INTO ZULU ROAD,	MASHU STATION VIA MALANDELA ROAD, RIGHT INTO LEFT INTO LUTHULI ROAD, RIGHT INTO NDLONDLO ROAD, JANE ROAD INTO KWAMASHU TAXI RANK (MALANDELA JTE BACK.
12.11	ROAD, LEFT INTO MPUKANE ROAD, RIGHT I	DELA ROAD, LEFT INTO BHEJANE ROAD, RIGHT INTO NYALA NTO NYALA ROAD, INTO BUNGEZI RIGHT INTO NTUZUMA 'ER TAXI RANK AND RETURN ALONG THE SAME ROUTE
		IA MALANDELA ROAD, INTO BHEJANE ROAD, LEFT INTO HT INTO BUNGEZI ROAD, RIGHT INTO NTUZUMA ACCESS E ROUTE BACK.
		ELA ROAD, INTO BHEJANE ROAD, LEFT INTO MPUNZI ROAD, DWE ROAD, LEFT INTO INGCEBO DRIVE, LEFT INTO DIRECT RETURN.

		transport	GAZETTE
22		Department:	LGKZNG23-2017-SEP
Carsene		Transport Province of KwaZulu-Natal	REGION: ALL
12.12		/AMASHU TAXI RANK INTO MALANDELA ROAD, RIGHT INTO MKHIW/	
12.12	MCAKA ROAD, LE	OAD, RIGHT INTO MPANGELE ROAD, LEFT INTO PHOTHWE ROAD, L FT INTO SAGWACA ROAD, RIGHT INTO NKONJANE ROAD, LEFT INT TO THE RANK.	EFT INTO QOPHAMUTHI
12.13	RIGHT INT BEREA RO	/A-MASHU TAXI RANK, INTO MALANDELA ROAD, INTO INANDA ROAI TO N2, INTO WESTERN FREEWAY (N3) ALONG THE WESTERN FREE DAD NORTH, INTO OLD DUTCH ROAD, ALICE STREET, RIGHT INTO (CIAL, LEFT INTO FIELD STREET TO SOLDIER'S WAY TAXI RANK.	WAY (N3), LEFT INTO
		MMERCIAL ROAD, TURN RIGHT INTO GARDNER STREET, RIGHT IN N FREEWAY.	TO PINE STREET TO
	ROAD, IN	LDIER'S WAY TAXI RANK, TO FIELD STREET, LEFT INTO LEOPOLD TO WESTERN FREEWAY (N3), INTO N2, INANDA ROAD OFF-RAMP, II ELA ROAD.	
12.14	FROM KW	/AMASHU SECTIONS C,D,& B,K & J AND L & M TO DURBAN	
	2.1 C, D &	B:	
	ROAD, LE INTO WES DUTCH RO	E ROAD, RIGHT INTO ISIGWEGWE ROAD, INTO ISIPINGO ROAD, LEF FT INTO MALANDELA ROAD, INTO INANDA ROAD, INTO INANDA HIG STERN FREEWAY (N3) ALONG WESTERN FREEWAY (N3), LEFT TO B OAD, ALICE STREET, RIGHT INTO GREY STREET, LEFT INTO COMM ER'S WAY TAXI RANK.	HWAY, RIGHT INTO N2, EREA ROAD NORTH, OLD
	ALTERNA	TIVELY.	
	FROM CO FREEWAY	MMERCIAL ROAD, RIGHT GARDNER STREET, RIGHT INTO PINE STF /.	REET INTO WESTERN
	ALTERNA	TIVELY.	
	MALANDE	ELA ROAD, M25, N2, INTO WESTERN FREEWAY (N3).	
	2.2 K & J		
	ROAD, LE UNDLONE INTO N2 II BEREA RO	IE ROAD, LEFT INTO SIGWACA ROAD, RIGHT INTO PHOTHWE ROAD FT INTO MCAKA ROAD, LEFT INTO MKHIWANE ROAD, RIGHT INTO N DLO ROAD, RIGHT INTO MALANDELA ROAD, INANDA ROAD, INTO INI NTO WESTERN FREEWAY (N3) EAST BOUND, ALONG TO WESTERN DAD NORTH,INTO OLD DUTCH ROAD, ALICE STREET, RIGHT INTO G CIAL, LEFT INTO FIELD, TO SOLDIER'S WAY TAXI RANK.	NYALA ROAD, INTO DANDA HIGHWAY, RIGHT FREEWAY (N3), LEFT TO
	ALTERNA	TIVELY	
	FROM CO FREEWAY	MMERCIAL ROAD, RIGHT INTO GARDNER STREET, RIGHT INTO PIN /.	E STREET TO WESTERN
	ALTERNA	TIVELY.	
	MALANDE	ELA ROAD, M25, N2, INTO WESTERN FREEWAY (N3).	
	2.3. L & M	:	
	LEFT INTO HIGHWAY (N3), LEFT	ROAD, RIGHT INTO HLOBANE ROAD, LEFT INTO LUTHULI ROAD, RI O NTOMBELA ROAD, RIGHT INTO MALANDELA ROAD, INTO INANDA Y, RIGHT INTO N2 WESTERN FREEWAY (N3) EAST BOUND, ALONG T I TO BEREA ROAD, INTO OLD DUTCH ROAD, ALICE STREET, RIGHT IMERCIAL, LEFT INTO FIELD STREET, TO SOLDIER'S WAY TAXI RAN	ROAD, INTO INANDA O WESTERN FREEWAY INTO GREY STREET, LEFT
	ALTERNA	TIVELY.	
	FROM CO	MMERCIAL ROAD, RIGHT INTO GARDNER STREET, RIGHT INTO PIN	E STREET TO WESTERN

		transport Department: Transport Province of KwaZulu-N	latal		GAZETTE LGKZNG23-2017-SEP REGION: ALL
	FREEWAY	1.			
	ALTERNA	TIVELY.			
	MALANDE	ELA ROAD, M25, N2, INT	O WESTERN FREE	VAY (N3).	
	ALTERNA	TIVELY.			
	ROAD, IN INTO NTC FREEWAY INTO OLD	TO MKHWANAZI ROAD, MBELA ROAD INTO INA ((N3) EAST BOUND, AL	LEFT INTO MAKHA NDA ROAD, INTOIN ONG TO WESTERN STREET, RIGHT INT	THINI ROAD, LEFT INTO ML ANDA HIGHWAY, RIGHT IN FREEWAY (N3), LEFT TO E O GREY STREET, LEFT INT	TO N2 INTO WESTERN BEREA ROAD NORTH,
	ALTERNA	TIVELY.			
	FROM CO		HT INTO GARDNER	STREET, RIGHT INTO PINE	STREET TO WESTERN
	ALTERNA	TIVELY.			
	MALANDE	ELA ROAD, M25, N2 INT	O WESTERN FREEV	/AY (N3).	
12.15	BESTER, ALONG B	CROSSROADS DIRECT HEJANE ROAD, LEFT IN	AND RETURN.ALOI TO SIBISI ROAD, RI	O APPROVED TAXI RANK I NG MALANDELA ROAD, LEF GHT INTO NYALA ROAD, R M25 ON- RAMP AND PROC	T INTO BHEJANE ROAD, IGHT INTO BHUNGEZI
				OAD, RIGHT INTO ZULU RO. ND PROCEED TO CROSSRI	
	MALANDE ST.JOHN	LA ROAD, INTO INAND	A ROAD, RIGHT INT DLD MAIN ROAD (M3	ANY OF THE ROUTES ABO O THE N2, RIGHT INTO M19 31), LEFT INTO CROMPTON	9, ALONG THE M19, INTO
12.16	ALONG M ALONG TI	ALANDELA ROAD, RIGH HE M41 RIGHT INTO WI	IT INTO M25, LEFT I CK STREET, LEFT II	PPROVED TAXI RANK IN ST NTO THE N2, ALONG THE I NTO IRELAND STREET, RIG D ALONG R102 TO STANG	N2 LEFT INTO M41, 6HT INTO WICK STREET,
12.17	THE M19,	ALONG M19,LEFT INTO T INTO CROMPTON ST	SHEPSTONE ROAL	AD, INANDA ROAD, INANDA D, INTO BEVISS ROAD, RIG HILL STREET AND PROCEE	HT INTO OLD MAIN ROAD
12.18	6.A. KWA	-MASHU TO VERULAM	VIA GHANDI HOSPI	ΓAL.	
	LEFT INT IRELAND R102, RIG ROAD, IN	D PHOENIX HIGHWAY, I STREET, RIGHT INTO N HT INTO NORTHERN D TO NTUZUMA ACCESS	LEFT INTO R102, AL 10SS STREET RIGH RIVE, RIGHT INTO F ROAD, LEFT INTO E	TO HUNSLET ROAD, RIGHT ONG R102, RIGHT INTO WI T INTO WICKS STREET, LE PHOENIX HIGHWAY, RIGHT HUNGEZI ROAD, LEFT INT IALANDELA ROAD AT KWA	CKS STREET, LEFT INTO FT INTO R102, ALONG INTO INDUSTRIAL PARK O NYALA, RIGHT INTO

		transport	GAZETTE
22		Department:	LGKZNG23-2017-SEP
		Transport	REGION: ALL
ALSO DIA	ME SAUE	Province of KwaZulu-Natal	REGION: ALL
12.19	KWA-MAS	SHU TAXI RANK TO KWAMASHU L & M (WITHIN TOWNSHIP).	
	FROM KV	VA-MASHU TO CROSSROADS.	
	INTO HLC	SHU TAXI RANK TO CROSSROAD VIA MALANDELA ROAD, LEFT INTO E DBANE ROAD, LEFT INTO NDLONDLO ROAD, LEFT INTO LUTHULI ROA EFT INTO NTOMBELA ROAD INTO MALANDELA ROAD (CROSSROAD TA	D, RIGHT INTO ZULU
	10.2 FRO	M KWA-MASHU TO M SECTION (NHLUNGWANE).	
	ROAD LE	VA-MASHU TAXI RANK VIA MALANDELA ROAD LEFT INTO BHEJANE RO FT INTO MPUKANE ROAD, RIGHT INTO NYALA ROAD, LEFT INTO BUN A ACCESS ROAD, RIGHT INTO M25, INTO BESTER TAXI RANK AND RE	GEZI ROAD, RIGHT INTO
	10.3 FRO	M KWA-MASHU TO BESTER	
	SIBISI RO	VA-MASHU TAXI RANK TO BESTER VIA MALANDELA ROAD, INTO BHE. DAD, RIGHT INTO NYALA ROAD, RIGHT INTO BUNGEZI ROAD, RIGHT IN D BESTER RANK AND RETURN ALONG THE SAME ROUTE.	
	10.4 FRO	M KWA-MASHU TO L SECTION	
	MBONDW	SHU TAXI RANK INTO MALANDELA ROAD, INTO BHEJANE ROAD, LEFT /E ROAD,RIGHT INTO INGCEBO DRIVE, LEFT INTO IMBONDWE ROAD, RECT AND RETURN.	
	10.5 FRO	M KWA-MASHU TAXI RANK TO N SECTION.	
	ROAD, IN	VA-MASHU TAXI RANK INTO MALANDELA ROAD, INTO BHEJANE ROAD TO UNDIYAZANA DRIVE, LEFT INTO MBONDWE ROAD, LEFT INTO EGI ATHINTA DRIVE, LEFT INTO IBOHLOLOLO DRIVE, AND RETURN ALONG	JGWINI STREET, LEFT
	10.6 KWA	-MASHU TAXI RANK TO K & J.	
	MCAKA R ROAD, LE	VA-MASHU TAXI RANK INTO MALANDELA ROAD, RIGHT INTO MKHIWA COAD, RIGHT INTO MPANGELE ROAD, LEFT INTO PHOTHWE ROAD, LE FT INTO SAGWACA ROAD, RIGHT INTO NKONJANE ROAD LEFT INTO TO THE RANK.	FT INTO QOPHAMUTHI
12.20	9.A. CRO	SSROADS TAXI RANK TO KWA-MASHU STATION VIA C & D.	
	INTO SIG	CROSSROADS TAXI RANK TO C & D VIA MALANDELA ROAD, INTO UBI WEGWE ROAD, LEFT INTO INGOME ROAD, RIGHT INTO AMANZIMTOT ROAD AND RETURN BACK ALONG THE SAME ROUTE.	
	NTOMBEI RIGHT IN	CROSSROADS TAXI RANK TO KWA-MASHU STATION VIA MALANDELA LA ROAD, RIGHT INTO ZULU ROAD, LEFT INTO LUTHULI ROAD, RIGHT TO HLOBANI ROAD, LEFT INTO BHEJANE ROAD INTO KWA-MASHU TA ND RETURN ALONG THE SAME ROUTE.	INTO NDLONDLO ROAD,
12.21	KWA-MAS	SHU TAXI RANK TO B & D ROUTES.	
	ROAD, UE ROAD, RI PHEPHEL ROAD AN	VA-MASHU B RANK TO KWA-MASHU TAXI RANK (UMSUNDUZI ROAD) I BUBANE ROAD, LEFT INTO ISIHLABELELO ROAD, LEFT INTO SIKHINDI GHT INTO O ROAD, RIGHT INTO MQHINO ROAD, RIGHT INTO THABATHA ROAD, ID BACK TO ISIHLABELELO ROAD, VIA UMBANDO ROAD, INTO SIGWE UZI ROAD TO KWA-MASHU TAXI RANK (UMSUNDUZI RANK) AND BACH D.	ROAD, LEFT INTO GIYA RIGHT INTO SIKHINDI GWE ROAD, INTO



OUTWARDS: FROM POINT ROAD, RIGHT INTO BAY TERRACE ROAD, RIGHT INTO STANGER STREET, INTO ARGYLE ROAD, INTO UMGENI ROAD, INTO M25, LEFT INTO MALANDELA ROAD, INTO KWA-MASHU TAXI RANK.

			transport Department: Transport Province of KwaZulu	Natal		L	GAZETTE GKZNG23-2017-SEP REGION: ALL
1)	Ар	plication N	lumber: APP0092073		2)	Gazette Number: LGKZ	ZNG23-2017-SEP
3)	ID I	NO . 69102	V MHLONGO 75399081 CATOR-MANOR TAXI	ASSOCIATION	4)	Applicant Address: L 854 MSHIZA ROAD KWAMASHU DURBAN KWAZULU NATAL KWA-ZULU NATAL 4360	
5)			nce Holder: NOT APPI APPLICABLE	LICABLE	6)	Existing Licence Holde	er Address:
7)	Ту	pe of appli	cation: NEW OPERAT	ING LICENCE	8)	Operating Licence Nur	mber: NOTAVAILABLE
9)	Vel	hicle Type	: MINIBUS TAXI		10)	1 X 9-16 (SEATED) + 0	(STANDING)
11)	Re	gion: DUR	BAN CENTRAL				
12.1		INWARD . TAXI STO		K NO. 70 (DURBAR	ROAD)	CATO MANOR TO DUR	BAN (VICTORIA STREET
		BELLAIR F ROAD, LE INTO AN (ROAD SO STREET F	ROAD, RIGHT INTO JA FT INTO AN ONRAMP DFF-RAMP T BEREA R UTH, INTO BEREA RO	N SMUTS HIGHWA' TO THE WESTERN OAD NORTH, RIGH AD, INTO WEST ST	Y, LEFT FREEW T INTO REET LI	INTO BRICKFIELD ROA (AY (N3), EASTBOUND,	DAD, LEFT INTO BEREA T LEFT INTO QUEENS
		FROM RA FRANCOU GALE STF LEFT INTO WEST STI	S ROAD, LEFT INTO U REET, RIGHT INTO MO D CANONGATE ROAD REET}] - LEFT INTO FII	MBILO ROAD [RIGH ORE ROAD, LEFT II AND PROCEED TO ELD STREET, LEFT	IT INTO NTO WA CANON INTO Q	OAD, LEFT INTO BOOT BEREA ROAD INTO WE RWICK AVENUE {ALON IGATE SOUTH TAXI RAI UEEN STREET, RIGHT I DIERS WAY BUS RANK	ST STREET OR INTO IG WARWICK AVENUE, NK} OR {RIGHT INTO INTO VICTORIA STREET
		RESTRIC	TED FROM PICKING U	P ALONG BEREA R	OAD SC	OUTH AND WEST STREE	ET

		transport Department: Transport Province of KwaZulu-Nata	ıl	GAZETTE LGKZNG23-2017-SEP REGION: ALL
12.2	ENSIMBI	NI (PUTNEY PLACE) TO DU	IRBAN (VICTORIA STREET TAXI STOP).	
	PLACE/S DUNBAR HIGHWAY WESTERI NORTH, F INTO WES	TAFFORD CRESCENT, ALO ROAD, RIGHT INTO WIGGII / LEFT INTO BRICKFIELD R N FREEWAY (N3)EASTBOU RIGHT INTO BOTANIC GARI ST STREET, LEFT INTO FIE	E INTERSECTION OF NUBIAN AVENUE AN NG NUBIAN AVENUE, LEFT INTO BOROUG NS ROAD, LEFT INTO BELLAIR ROAD, RIGI OAD, LEFT INTO RANDLES ROAD, LEFT IN ND, ALONG THE N3, LEFT INTO AN OFF-R DENS ROAD, LEFT INTO BEREA ROAD SO LD STREET, LEFT INTO QUEENS STREET, TORIA STREET OPPOSITE SOLDIER'S WA	SH ROAD, LEFT INTO HT INTO JAN SMUTS ITO AN ON-RAMP TO THE AMP TO BEREA ROAD UTH, INTO BEREA ROAD , RIGHT INTO VICTORIA
	ALTERN	ATIVE		
	PLACE/S DUNBAR INTO BEF WARWICI CANONG QUEEN S SOLDIER (CANONG AVENUE ROAD, LE WESTERI NORTH, I	TAFFORD CRESCENT, ALO ROAD, LEFT INTO BOOTH REA ROAD INTO WEST STR & AVENUE {ALONG WARWI ATE SOUTH TAXI RANK} OI TREET, RIGHT INTO VICTO S WAY BUS RANK. INWAR GATE SOUTH TAXI RANK)FF AND PUTNEY PLACE/STAF FT INTO DUNBAR ROAD, FN N FREEWAY(N3), EASTBOL NTO OLD DUTCH ROAD, RI	IE INTERSECTION OF NUBIAN AVENUE AN NG NUBIAN AVENUE, RIGHT INTO BOROL ROAD, INTO FRANCOIS ROAD, LEFT INTO EET OR INTO GALE STREET, RIGHT INTO CK AVENUE, LEFT INTO CANONGATE ROA R RIGHT INTO WEST STREET} LEFT INTO ORIA STREET TO THE END POINT ON VICT D JOURNEY - FROM ENSIMBINI (PUTNEY ROM THE STARTING POINT AT THE INTER FORD CRESCENT, ALONG NUBIAN AVEN RIGHT INTO WIGGINS ROAD, LEFT INTO AN JND, ALONG THE N3, LEFT INTO AN OFF-R IGHT INTO MARKET ROAD, RIGHT INTO LE TO THE END POINT AT CANONGATE ROA	IGH ROAD, RIGHT INTO UMBILO ROAD (RIGHT MOORE ROAD, LEFT INTO AD AND PROCEED TO FIELD STREET, LEFT INTO ORIA STREET OPPOSITE PLACE) TO DURBAN SECTION OF NUBIAN UE, LEFT INTO BOROUGH N ON-RAMP TO THE CAMP TO BEREA ROAD EOPOLD STREET, INTO
	RESTRIC	TED FROM PICKING UP AL	ONG BEREA ROAD SOUTH AND WEST ST	REET.
	RETURN			
	ROAD, IN ROAD, LE RIGHT IN NUBIAN A PUTNEY	TO THE WESTERN FREEW FT INTO BRICKFIELD ROA TO WIGGINS ROAD, LEFT I AVENUE AND PROCEED TO PLACE AND STAFFORD CR	ANK (DURBAN) TO: ENSIMBINI (PUTNEY PL AY, (N3), WESTBOUND LEFT INTO AN OFF D, RIGHT INTO JAN SMUTS HIGHWAY, LEF NTO DUNBAR ROAD, RIGHT INTO BOROU O THE END POINT AT THE INTERSECTION RESCENT. IA STREET TAXI STOP TO STARTING POIN	-RAMP TO BRICKFIELD T INTO BELLAIR ROAD, GH ROAD, RIGHT INTO OF NUBIAN AVENUE AND

		transport		GAZETTE
SA.		Department: Transport		LGKZNG23-2017-SEP
- Calor	NAME SAUR	Province of KwaZulu-Natal		REGION: ALL
12.3	VIEW RO UMKUBA ROAD, AI BELLAIR ROAD, LE INTO AN	AD, LEFT INTO SUNDERLAN AN DRIVE, RIGHT INTO RIDO ND PROCEED ALONG BELLA ROAD, RIGHT INTO JAN SM EFT INTO AN ON-RAMP TO T OFF-RAMP TO BEREA ROAL	ALONG DUNBAR ROAD, CROSS OVER BO ID ROAD, LEFT INTO UMKUBAAN DRIVE, F GE VIEW ROAD, RIGHT INTO BOOTH ROA AIR ROAD TO THE RANK ON BELLAIR ROA UTS HIGHWAY, LEFT INTO BRICKFIELD R 'HE WESTERN FREEWAY (N3), EASTBOUF O NORTH INTO OLD DUTCH ROAD, RIGHT O CANONGATE SOUTH TAXI RANK.	RETURN ALONG D, LEFT INTO BELLAIR AD, AND PROCEED ALONG OAD, LEFT INTO RANDLES ND, ALONG THE N3, LEFT
	WEST ST	TO BOTANIC GARDENS RO REET, LEFT INTO FIELD STI END POINT ON VICTORIA ST	AD, LEFT INTO BEREA ROAD SOUTH, INT REET, LEFT INTO QUEEN STREET, RIGHT REET OPPOSITE SOLDIERS WAY BUS RA	INTO VICTORIA STREET
	MANORS		TO STARTING POINT: RANK NO: 70 (DUN	
	STREET, WESTBO JAN SMU	LEFT INTO LEOPOLD STRE UND, LEFT INTO AN OFF-RA TS HIGHWAY, LEFT INTO BE	STREET, RIGHT INTO QUEEN STREET, RI ET, INTO CANONGATE ROAD INTO THE W MP TO BRICKFIELD ROAD, LEFT INTO BR ELLAIR ROAD, RIGHT INTO WIGGINS ROA PROCEED TO RANK NO: 70 DUNBAR.	/ESTERN FREEWAY (N3), RICKFIELD, RIGHT INTO
	AVENUE,		ORE ROAD, LEFT INTO WARWICK AVENU DAD AND PROCEED TO CANONGATE SOU	
	WESTBO JAN SMU RIDGE VI UMKUBA	UND, LEFT INTO CANONGA TS HIGHWAY, LEFT INTO BE EW ROAD, LEFT INTO SUNE	NK, INTO CANONGATE ROAD, INTO WEST TE ROAD, INTO AN OFF-RAMP TO BRICKF ELLAIR ROAD PROCEED LEFT INTO BOOT DERLAND ROAD, LEFT INTO UMKUBAAN E GE VIEW ROAD, ACROSS BOOTH ROAD IN BAR ROAD.	ELD ROAD, RIGHT INTO TH ROAD, LEFT INTO DRIVE, RETURN ALONG
12.4	FROM RA FROM RA BELLAIR ROAD, LE LEFT INT ROAD, RI PROCEE CANONG CATO MA OFF-RAM LEFT INT ROAD AN TAXI STO VICTORIA STREET, OFF-RAM LEFT INT	ANK NO.70 (DUNBAR ROAD) ANK NO.70 ON DUNBAR ROAD ROAD, RIGHT INTO JAN SM EFT INTO AN ON-RAMP TO T O AN OFF-RAMP TO BEREA IGHT INTO MARKET ROAD, I D TO THE END POINT AT CA ATE ROAD SOUTH TAXI RAI NOR. INTO CANONGATE RO IP TO BRICKFIELD ROAD, LE O BELLAIR ROAD, RIGHT IN ID PROCEED TO RANK NO:7 OP TO STARTING POINT: RAI A STREET, RIGHT INTO QUE INTO CANONGATE ROAD, LE INTO CANONGATE ROAD, LE	CATO MANOR TO DURBAN (CANONGATI AD, ALONG DUNBAR ROAD, RIGHT INTO V UTS HIGHWAY, LEFT INTO BRICKFIELD R HE WESTERN FREEWAY, (N3), EASTBOU ROAD NORTH, ALONG BEREA ROAD NOI RIGHT INTO LEOPOLD STREET, INTO CAN NONGATE SOUTH TAXI RANK. RETURN J NK (DURBAN) TO STARTING POINT: RANK DAD, INTO WESTERN FREEWAY (N3), WES EFT INTO BRICKFIELD ROAD, RIGHT INTO TO WIGGINS ROAD, LEFT INTO DUNBAR NK NO:70 (DUNBAR ROAD) CATO MANOR EN STREET, RIGHT INTO RUSSEL STREE NTO THE WESTERN FREEWAY (N3) WEST EFT INTO BRICKFIELD ROAD, RIGHT INTO TO THE WESTERN FREEWAY (N3) WEST EFT INTO BRICKFIELD ROAD, RIGHT INTO TO THE WESTERN FREEWAY (N3) WEST EFT INTO BRICKFIELD ROAD, RIGHT INTO TO WIGGINS ROAD, LEFT INTO DUNBAR	VIGGINS ROAD, LEFT INTO OAD, LEFT INTO RANDLES ND, (N3), ALONG THE N3, RTH, INTO OLD DUTCH IONGATE ROAD AND IOURNEY - FROM (NO:70 (DURBAR ROAD) STBOUND, LEFT INTO AN JAN SMUTS HIGHWAY, ROAD, ALONG DUNBAR - FROM VICTORIA STREET .FROM PICK UP POINT ON T, LEFT INTO LEOPOLD TBOUND, LEFT INTO AN JAN SMUTS HIGHWAY,

	2		transport			GAZETTE
2			Department:			LGKZNG23-2017-SEP
			Transport Province of KwaZulu-Natal			REGION: ALL
	SUKU	SAUNC .				
1)	Ар	plication N	Number: APP0092075	2)	Gazette Number: LGP	KZNG23-2017-SEP
3)	ID	NO. 68053	S MAKHATHINI 05466084 CHESTERVILLE WESTVILLE TA	4)	Applicant Address: 679 ROAD CHESTERVILLE 4091	
5)			nce Holder: NOT APPLICABLE APPLICABLE	6)	Existing Licence Hole NOT APPLICABLE	der Address:
7)	Ту	pe of appli	cation: NEW OPERATING LICENCE	8)	Operating Licence N	umber: NOTAVAILABLE
9)	Ve	hicle Type	: MINIBUS TAXI	10)	1 X 9-16 (SEATED) +	0 (STANDING)
11)	Re	gion: DUR	BAN CENTRAL			
12.1		FROM CH RANK).	ESTERVILLE TOWNSHIP, CHESTERVILLE I	EXTEN	SION 1&2 TO DURBAI	N (TOMATOHALL TAXI
		INTO DEN ROAD, TU FRANCOI WARWICH STREET) STREET) MARKET I	ROUTE: FROM CHESTERVILLE, CHESTERV IIS SHEPSTONE ROAD, INTO CHESTERVIL IRN RIGHT INTO BOOTH ROAD, LEFT TO B S ROAD, TURN LEFT INTO UMBILO ROAD, X AVENUE, RIGHT INTO ALICE STREET, RI OR{ LEFT INTO WEST STREET, TURN LEFT TURN RIGHT INTO RUSSELL STREET, TUR ROAD RIGHT INTO SERVICE ROAD BEHINE D RETURN AS FOLLOWS.	LE EX Ellai Turn Ght II f Intc N Lef	TENSION 1, RETURN A R ROAD RIGHT INTO L RIGHT INTO BEREA R NTO SOLDIERS' WAY, ALIWAL STREET, TUF T INTO LEOPOLD STR	ALONG DENI SHEPTONE JMBILO RIGHT INTO ROAD (LEFT INTO RIGHT INTO PINE RN LEFT INTO PINE REET, LEFT INTO
		RETURN.				
		INTO SYD BOOTH R ALONG DI CHESTER	ARWICK AVENUE (TOMATO HALL TAXI RAN NEY ROAD, TURN RIGHT INTO FRANCOIS OAD, TURN LEFT INTO DENIS SHEPSTONE ENIS SHEPSTONE ROAD, INTO NGWENYA AVILLE EXTENSION 2 AND PROCEED TO CH	RÓAE E INTC ROAE HESTE	D, LEFT INTO BELLAIR D CHESTERVILLE EXTE D, TURN LEFT INTO A F ERVILLE TOWNSHIP.	ROAD RIGHT INTO ENSION AND RETURN
			ASSENGERS TO BE PICKED ALONG WEST			
12.2		EXTENSIO EXTENSIO	ESTERVILLE EXTENSION 3 INTO CHESTEF DN 2 INTO NGWENYA ROAD, INTO DENNIS DN 1 RETURN ALONG DENNIS SHEPSTONE ROAD TAXI RANK ON BELLAIR ROAD OPPO 	SHEF E TUR	STONE ROAD, INTO C N RIGHT INTO BOOTH	CHESTERVILLE I ROAD, RIGHT INTO
		HOSPITAI ROAD INT ROAD, LE	E TAXI RANK ON BELLAIR ROAD OPPOSIT ., RIGHT INTO BELLAIR ROAD, LEFT INTO I O CHESTERVILLE EXTENSION RETURN AI FT INTO ROAD LEADING TO CHESTERVILL O CHESTERVILLE EXTENSION 3 TAXI RAN	BOOT LONG LE EX	H ROAD, LEFT INTO D DENNIS SHEPSTONE	ENNIS SHEPSTONE ROAD INTO NGWENYA



transport

GAZETTE LGKZNG23-2017-SEP

Transport Province of KwaZulu-Natal

REGION: ALL

12.3 GENERAL CONDITIONS:1. ON THE INWARD JOURNEY TO TOMATO HALL TAXI RANK NO PASSENGERS MAY BE PICKED UP IN THE CBD AND ON THE RETURN JOURNEY NO PASSENGERS MAY BE SET DOWN IN THE CBD (TAKE CBD BEING BEREA STREET, ALICE STREET, SOLDIERS WAY, PINE STREET, WEST STREET, ALIWAL STREET, RUSSEL STREET, LEOPOLD STREET, SYDNEY ROAD, UMBILO ROAD PRAUCOIS AND LIKE) 2. PICKING UP OF PASSENGERS EN ROUTE IS SUBJECT TO AGREEMENT WITH AFFECTED TAXI ASSOCIATION AS CONTEMPLATED BY SECTION 88(2) (6) OF ACT 22 OF 2000.3. ON FORWARD JOURNEY NO PASSENGERS MAY BE PICKED UP ALONG WIGGINS ROAD FROM THE CORNER OF WIGGINS AND NEW DUNBAR ROADS (EGGUMENI) UNTIL REACHING BELLAIR ROAD AND ON THE RETURN JOURNEY NO PASSENGERS MAY BE SET DOWN ON THE SAME STRECH OFROAD. 4. PASSENGERS MAY ONLY BE PICKED OR SET DOWN AT DESIGNATED TAXI STOPS OR TAXI RANK AND BUS RANK OR BUS STOPS MAY NOT BE USED. 5. ENTRY OR RANKING ON PRIVATE PROPERTY IS NOT PERMITTED WITHOUT WRITTEN PERMISSION OF THE LANDLORD, A COPY OF WHICH MUST BE SUPPLIED TO THE BOARD. 6. WITHOUT HAVING ENTERED INTO AN AGREEMENT WITH OTHER OPERATORS ON A COMMON ROUTE, AS CONTEMPLATED BY SECTION 88(2) (B) OF ACT 22 OF 2000, THE PICKING UP OR SETTING DOWN OF PASSENGERS ON SUCH ROUTE IS NOT PERMITTED. A COPY OF SUCH AGREEMENT MUST BE SUPPLIED TO THE BOARD. 7. AT RANKS, WHETHER ON STREET OR OFF STREET, ONLY THE TAXIS THAT CAN BE ACCOMODATED IN THE DEMARCATED AREA MAY OCCUPY THE RANK, EXCESS VEHICLES MUST HOLD ELSEWHERE AT DESIGNATED HOLDING AREAS. 8. RANK PERMITS OR LETTERS OF AUTHORITY MUST BE PRODUCED INRESPECT OF ALL RANKS IN MUNICIPAL AREAS, IN PARTICULAR MAJORTOWNS AND CITIES AND IN PARTICULAR INTER-PROVINCIAL DESTINATIONS. 9. THE ALLOCATION OF ANY ROUTE OR PORTION OF A ROUTE IS SUBJECT TO THE CONDITION THAT IT HAS BEEN APPROVED AND ALLOCATED IN GOOD FAITH AND THAT SUCH ROUTE WILL BE INVALID SHOULD IT TRANSPIRE THAT THE ROUTE OR PORTION THERE OF WILL, OR HAS CAUSED CONFLICT DUE TO IT HAVING BEEN APPROVED BASED ON INCORRECT OR FALSE INFORMATION SUPPLIED TO THE BOARD OR AS ARESULT OF AN ERROR. IN SUCH INSTANCE THE OPERATING LICENCE MUST BE RETURNED TO THE BOARD FOR CORRECTION.10. THE VEHICLE MUST BE COVERED BY MOTOR VEHICLE INSURANCE ASWELL AS PERSONAL LIABILITY INSURANCE FROM DURBAN TO WESTVILLE PRISON. 12.4 INWARD JOURNEY: FROM UNIVERSITY AVENUE TAXI RANK INTO WARWICK AVENUE LEFT INTO CANONGATE ROAD INTO THE WESTERN FREEWAY (N3), LEFT INTO AN OFF-RAMP INTO SPINE ROAD RIGHT INTO SPINE ROAD EXTENSION LEADING TO THE WESTVILLE PRISON TAXI RANK. RETURN. FROM WESTVILLE PRISON INTO SPINE ROAD LEFT INTO ON RAMP INTO THE WESTERN FREEWAY (N3) EASTBOUND, INTO OLD DUTCH ROAD, RIGHT INTO MARKET ROAD, RIGHT INTO SERVICE STATION ROAD BEHIND THE ENGLISH MARKET, RIGHT INTO AGAIN INTO SERVICE ROAD INTO UNIVERSITY AVENUE TAXI RANK. CONDITION SPECIFIC TO ROUTE 4 IN TERM OF SECTION 25(1)(C) THE PERMITS OF MEMBERS OF CHASTERVILLE WESTVILLE TAXI ASSOCIATION WHO ARE PERMITTED TO OPERATE THE DURBAN PAVILLION/WESTVILLE PRISON ROUTE AS AT20/11/2003 ARE AMENDED AS FOLLOWS: 2.1 THE ROUTE TO BE USED IS THAT AS GIVEN AS PER THE RECOMMENDATION OF ETHEKWINI MUNICIPALITY AND 2.2 THAT NO PICKING UP OR DROPPING AT THE PAVILLION SHOPPING CENTRE OR ON SPINE ROAD, IS PERMITTED UNTIL SUCH TIME AS THE ASSOCIATION IS AUTHORIZED TO RANK ON THE PAVILLION PROPERTY BY THE OWNER OF THE PAVILION COMPLEX. 2.3 THAT THE ASSOCIATION UTILIZES THE UNIVERSITY AVENUE TAXI RANK. 3. THAT THIS DECISION IS REVIEWABLE BY THE BOARD AT THE STAGE WHEN THE ETHEKWINI MUNICIPALITY HAS MADE RECOMMENDATIONS ARE AS REGARDS THE NUMBERS OF VEHICLES NEEDED TO SATIFY THE COMMUTER DEMAND ON THE ROUTE.

CONTINUES ON PAGE 130 - PART 2

This gazette is also available free online at www.gpwonline.co.za



KwaZulu-Natal Province KwaZulu-Natal Provinsie

Isifundazwe saKwaZulu-Natali

Provincial Gazette • Provinsiale Koerant • Igazethi Yesifundazwe


(Registered at the post office as a newspaper) • (As 'n nuusblad by die poskantoor geregistreer) (Irejistiwee njengephephandaba eposihhovisi)

PIETERMARITZBURG

Vol. 11

5 OCTOBER 2017 5 OKTOBER 2017 5 KUMFUMFU 2017 No. 1884

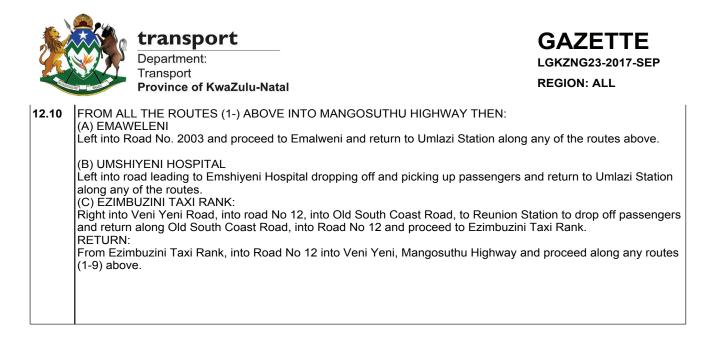
PART2 OF 2



q

	transport Department: Transport Province of KwaZulu-Natal	GAZETTE LGKZNG23-2017-SEP REGION: ALL
12.5	3 B: FROM CHESTERVILLE EXTENSION 1, 2 & 3 TO INKOSI ALBERT LUTH	ULI(CATO MANOR) HOSPITAL.
	INWARD JOURNEY: FROM CHESTERVILLE EXTENSION 3 INTO CHESTER' CHESTERVILLE EXTENSION 2 INTO NGWENYA ROAD, INTO DENNIS SHE CHESTERVILLE EXTENSION 1, RETURN ALONG DENNIS SHEPSTONE, TU RIGHT INTO BELLAIR ROAD TAXI RANK ON BELLAIR ROAD OPPOSITE INF MANOR) HOSPITAL.	PSTONE ROAD, INTO IRN RIGHT INTO BOOTH ROAD,
	RETURN.	
	FROM THE TAXI RANK ON BELLAIR ROAD OPPOSITE INKOSI ALBERT LUT HOSPITAL, RIGHT INTO BELLAIR ROAD, LEFT INTO BOOTH ROAD, LEFT I ROAD INTO CHESTERVILLE EXTENSION RETURN ALONG DENNIS SHEPS ROAD, LEFT INTO ROAD LEADING TO CHESTERVILLE EXTENSION 2 INTO THEN INTO CHESTERVILLE EXTENSION 3 TAXI RANK.	NTO DENNIS SHEPSTONE STONE ROAD INTO NGWENYA
12.6	FROM CHESTERVILLE TO DURBAN	
	INWARD JOURNEY FROM CHERVILLE EXTENSION 3 TO CHESTERVILLE T ROAD INTO NETLLETON ROAD, INTO WIGGINS ROPAD, TURN RIGHT INTO BELLAIR ROAD, INTO JAN SMUTS HIGHWAY, TURN LEFT INTO BRICKFIEL TURN LEFT INTO BEREA ROAD NORTH, PROCEED TO OLD DUTCH ROAD INTO MARKET ROAD OR RIGHT INTO A SRVICE ROAD BEHIND ENGLISH I TAXI RANK AND RETURN AS FOLLOWS: FROM TOMATO HALL TAXI RANK TURN LEFT INTO CANONGATE ROAD, PROCEED THE WESTERN FREEWA LEFT INTO BRICKFIELD ROAD OFF-RAMP, TURN LEFT INTO BRICKFIELD, HIGHWAY, TURN LEFT INTO BELLAIR ROAD, TURN RIGHT INTO WIGGINS AND PROCEED ALONG MAHLATHI TO CHESTERVILLE TOWNSHIP AND TO TAXI RANK.	O WIGGINS ROAD, LEFT INTO D ROAD, TURN LEFT INTO N3 N, INTO ALICE STREET (RIGHT MARKET) INTO TOMATO HALL INTO WARWICK AVENUE, AY (N3), WESTBOUND, TURN TURN RIGHT INTO JAN SMUTS ROAD, INTOMAHLATHI ROAD
12.7	FROM CHERSTERVILLE EXTENSION 2, TURN INTO NGWENYA ROAD, INTO INTO CHESTERVILLE EXTENSION1, RETURN ALONG DENNIS SHEPSTONE BOOTH ROAD, LEFT INTO BELLAIR ROAD RIGHT INTO UMBILO ROAD RIG TURN LEFT INTO UMBILO ROAD, TURN RIGHT INTO BEREA ROAD (LEFT I INTO ALICE STREET, RIGHT INTO SOLDIER WAY, RIGHT INTO PINE STREE STREET, TURN LEFT INTO ALIWAL STREET, TURN LEFT INTO PINE STRE RUSSELL STREET, TURN LEFT INTO LEOPOLD, LEFT INTO MARKET ROAD BEHIND THE ENGLISH MARKET TO TOMATO HALL TAXI AND RETURN. FROM WARWICK AVENUE (TOMATO HALL TAXI RANK) TURN LEFT INTO NE BOOTH ROAD, TURN RIGHT INTO FRANCOIS ROAD, LEFT INTO BE BOOTH ROAD, TURN LEFT INTO DENNIS SHEPSTONE, INTO CHESTERVIL ALONG DENNIS SHEPSTONE, INTO NGWENYA ROAD, TURN LEFT INTO A CHESTERVILLE EXTENSION 2 AND PROCEED TO CHESTERVILLE TOWNS	E ROAD, TURN RIGHT INTO GHT INTO FRANCOIS ROAD, INTO WARWICK AVENUE RIGHT ET. OR {LEFT INTO WEST ET},TURN RIGHT INTO D, RIGHT INTO SERVICE ROAD WEST STREET, TURN RIGHT LLAIR ROAD, RIGHT INTO LE EXTENSION AND RETURN ROAD LEADING TO

		transport Department: Transport Province of KwaZulu-Natal			GAZETTE LGKZNG23-2017-SEP REGION: ALL
1)	Application	Number: APP0092084	2)	Gazette Number: LG	KZNG23-2017-SEP
'	Applicant: J ID NO. 6408 [.] Association		4)	Applicant Address: L 711 UMLAZI P O UMLAZI T/SHIP DURBAN KWA-ZULU NATAL 4001	
	5) Existing Licence Holder: NOT APPLICABLE 6) Existing Licence Holder Address: ID NO. NOT APPLICABLE NOT APPLICABLE NOT APPLICABLE				der Address:
7)	7) Type of application: NEW OPERATING LICENCE 8) Operating Licence Number: LKNKZN011649				
9)	Vehicle Type	e: MINIBUS	10)	1 X 14 (SEATED) + 0	(STANDING)
<u> </u>	Region: NIN	GIZMU 2			
12.1	APPROVED ROUTES M.N.R. UMLAZI WEST TAXI ASSOCIATION Route 1 From the corner of Nqewele Road and Ukhozi Road (Umlazi Station) along Ngqwele Road, left into Road No 804, into Zihlahla Road, Right into Ukhozi Road, left into Mangosuthu Highway and proceed to cnr rd 1202 and Mangosuthu Highway (Ezindongeni).				
12.2		ner Ngqwele Road and Ukhozi Road (Umlazi S and proceed to corner of road 1202 and Mango			
12.3	Mangosut	the corner of Ngqwele Road and Ukhozi Road(thu Highway, left into Josiah Dlamini Road, into thu Highway and proceed to Ezindongeni.			
12.4	Mangosut left into M	the corner of Ngqwele Road and Ukhozi Road(thu Highway, left into Josiah Dlamini Road, righ lpevu Road, left into Scqalaba Avenue, right int right into Mangosuthu Highway and proceed Ez	it into o Mpe	Mpevu Road, left intoRo vu Road, right into Road	ad no.108075 and return,
12.5		ne corner of Ngqwele Road and Ukhozi Road(L oad no.1204 and proceed to Ezindongeni.	Jmlazi	Station), along Ngqwele	e Road, into Road no.1103,
12.6		ne corner of Ngqwele Road and Ukhozi Road (I thu Highway, right into Road no.1403, into Road eni			
12.7	6. From corner of Ngqwele Road and Ukhozi Road (Umlazi Station), along Ngqwele Road, left into Mangosuthu Highway, right into Road no.1204, left into Road no.1203, into road no.1403, left intoPhila Ndwandwe Road, left into Mangosuthu Highway and proceed to Ezindongeni.				
12.8					
12.9	Highway,	orner of Ngqwele Road and Ukhozi Road (Umla left into Road No. 403, right into Veni Yeni Roa thu Highway.			



		transport Department: Transport	GAZETTE LGKZNG23-2017-SEP
SUSSED.	LINE SUN	Province of KwaZulu-Natal	REGION: ALL
11	-	I TO DURBAN eet North Taxi Rank into the M4, right	nto West Street, Field Street, Pine Street
			Moore Road, Warwick Avenue, Alice Street, Soldiers Way, Pine ad, Service Road, University Avenue Taxi Rank
	Bay Terrac (iv) Dalton Edwin Swa Dalton Tax	ce, Stanger Street, Pine Street to Univ Taxi Rank: M4 (Southern Freeway), lo ales VC Drive, into Umbilo Road, Gale	ft Edwin Swales off -ramp, right into South Coast Road, into Street, Moore Road, right into Sydney Road/ Williams Road to d, Wisely Road, Maydon Road, left into Moore Road, into
	into Leices	ood via Montclair - Mangosuthu Highw ster Road, left into Kenyon Howden Ro	y, left Old South Coast Road, left into Pendlebury Road, right ad, right into Montclair Road, right into Wood Road, into Roland o South Coast Road, Mangosuthu HighwayUmlazi
	RESTRIC	ng South Coast Road, right into Mango	GERS WITHIN THE MONTCLAIR AREA FROM ENTERING
	(vi) Jacobs	S.	
	Duranta R Road, left (b). Jacob	oad, left into Lansdowne Road, right ir into Bluff Road, left into South Coast F	y), Himalayas Road off-ramp, right into to Lerwick Road, left into Chamberlain oad or return along some route to Umlazi. outh Coast Road, right into Himalayas Road, Continue along ove.
	left into Ta Road left I	ara Road, into Grays Inn Road, and pro Into Lighthouse Road, left into Bluff Ro	limalayas off-ramp into Services Road, right into Duranta Road, ceed right into Tara Road, into Richarson Road, into Wesely ad (M16), and proceed to South Coast Road left into South Coast ed to starting point as per the forward route in reverse.
	CONDITIC FOR UML		RS ALONG THE ROUTE OTHER THAN THOSE DESTINED
	From Ezin Inanda Ro Stops and	ad (M21) to Springfield Industrial Area turn left into Seacow Lake Road and i	roceed from Mangosuthu Highway into and along N2, right into , dropping off passengers and picking up at designated Taxi eturn along SeaCow Lake Road to Inanda Road (M21) at Road, left onto N2 and return to Umlazi along the same route in
	CONDITIC AND SEA	ONS: NO PASSENGERS MAY BE PIC	KED UP AT SPRINGFIELD PARK OR ALONG INANDA ROAD

		transport Department: Transport Province of KwaZulu-Natal		GAZETTE LGKZNG23-2017-SEP REGION: ALL
12.12	Mangosut Stapleton Street, rig 11.2- Old Mangosut Road, left 11.3- Wes Mangosut right into A	New Germany hu Highway, N2 fREEWAY, n3(W Road, left into Old Main Road, rig ht into Hill Street and proceed to T Main Road hu Highway, N2 Freeway, N3 Wes into Old Main Road, left into Crom stmead hu Highway, N2 Freeway, N3 Wes Albert Road, left into Alexander Ro	estern Freeway), M13, left into Eden Roa ht intoEskim Road, left into Shepstone R axi Rank stern Freeway, M13 left into Eden Road, npton Street, right into Hill Street and pro stern Freeway, right into Richmond Road ad, left into Trafford Road, right into Gilli on Street, right into Hill Street and proce	oad, right into Crompton off-ramp right into Stapleton ceed to Taxi Rank. I, left into Westmead Road, ts Road, left into Richmond
12.13	M4(South- into Umbil Alternative Road, into (V) Clairw (a) Clairw Leiscester	o Road, Gale Street, Moore Road ely South Coast Road, Wesley Ro o Dalton Taxi Rank. ood: ood via Montclair - Mangosuthu Hi r Road, left intop Kenyon Howden	ff-ramp, right into South Coast Road, into , right into Sydney Road / Williams Road ad, Maydon Road, left into Moore Road, ghway, left Old South Coast, left into Pe Road, right into Montclair Road, right into it into South Coast Road, Mangosuthu H	to Dalton Taxi Rank. into Williams Road / Sydney ndlebury Road, right into o Wood Road, into Roland
	(b) Clairwo Mangos South Coa RESTRIC PENDLEE (Vii) Bluff	ood suthu Highway, Old South Coast F ast Road, right into Mangosuthu H TION : NO PICKING UP OF PASS SURY ROAD UNTIL REACHING S	Road, South Coast Road, right into Sirdar ighwayUmlazi. SENGERS WITHIN THE MONTCLAIR A	Road, and return along
	left into Ta Road left i Road righ	ara Road into Grays Inn Road and into Lighthouse Road left into Bluft t into Mangosuthu Highway and pi DNS: NO PICKING UP OF PASSE	Proceed right into Tara Road,into Richar Road (M16) and proceed to South Coas roceed to Starting point as per the forwar	rdson Road into Weseley st Road Left into South Coast rd route route in reverse.

		transport Department: Transport Province of KwaZulu-Natal	GAZETTE LGKZNG23-2017-SEP REGION: ALL
12.14	10. (A.) E Left into	DB L THE ROUTES (1 – 9) ABOVE INTO MANGOSUTHU HIGHWAY THEN: MAWELENI: o road no. 2003 and proceed to Emaweleni and return to Umlazi Station alo outes above.	ng any
	Left into	MSHIYENI HOSPITAL: o a road leading to Emshiyeni Hospital dropping off and picking up passeng urn to Umlazi Station along any of the routes above.	ers
	Right in Station and pro RETUR	ZIMBUZINI TAXI RANK: nto Veni Yeni Road, into road no. 12, into Old South Coast Road, to Reuniou to Drop off passengers and return along Old South Coast Road, into Road oceed to Ezimbuzini Taxi Rank. RN – From Ezimbuzini Taxi Rank, into Road no. 12 into Veni Yeni, Mangosu ay and proceed along any of routes (1-9) above.	l no. 12
		MLAZI TO DURBAN: reet North Taxi Rank: Into the M4, right into West Street, Field Street, Pine S	Street
		sity Avenue Taxi Rank: Into M4, left into Moore Road, Warwick Avenue, Alic le, Russel, Leopold Road, Market, Service Road, University Avenue T/R.	e Street, Right into Grey
		Road: West Street, right into Point Road, right into Bay Terrace, right into S It to Pine Street or University Avenue Taxi Rank.	hepstone Street, left into
	Edwin Swa Dalton Tax	n Taxi Rank: M4 (Southern Freeway), left Edwin Swales off-ramp, right into ales VC Drive, into Umbilo Road, Gale Street, Moore Road, Right into Sydn ki Rank. Alternatively South Coast Road, Wisely Road, Maydon Road, Left i ns Road / Sydney Road, into Dalton Road Taxi Rank.	ey Road / Williams Road to
	Pendlebur Montclair F	ood: ood via Montclair – Mangosuthu Highway, left Old South Coast Road, left ir y Road, right into Leiscester Road, left into Kenyon Howden Road, Right int Road, right into Wood Road, into Roland Chapman Drive, right into Blamey t into South Coast Road, Mangosuthu Highway Umlazi.	
	return alor RESTRIC	ood – Mangosuthu Highway, Old South Coast Road, South Coast Road, rig ng South Coast Road, right into Mangosuthu HighwayUmlazi TION : NO PICKING UP OF PASSENGERS WITHIN THE MONTCLAIR AF SURY ROAD UNTIL REACHING SOUTH COAST ROAD.	
	(vi) Jacobs	s:	
	Dúranta Ř Road, left (b). Jacob	osuthu Highway, M4 (Southern Freeway), Himalayas Road off-ramp, right in oad, left into Lansdowne Road, right into Lerwick Road, left into Chamberla into Bluff Road, left into South Coast Road or return along some route to Ur os via Werna- Mangosuthu Highway, South Coast Road, right into Himalaya of Road and continue as per route (a) above.	in nlazi.
	left into Ta Road left I	hu Highway, M4 (Southern Freeway), Himalayas off-ramp into Services Roa ra Road, into Grays Inn Road, and proceed right into Tara Road, into Richa nto Lighthouse Road, left into Bluff Road (M16), and proceed to South Coas t into Mangosuthu Highway and proceed to starting point as per the forward	arson Road, into Wesely st Road left into South Coast
	CONDITIC FOR UML	DNS: NO PICKING UP OF PASSENGERS ALONG THE ROUTE OTHER T AZI	HAN THOSE DESTINED

			transport Department: Transport Province of KwaZulu-Natal			GAZETTE LGKZNG23-2017-SEP REGION: ALL
1)	Ар	plication N	Number: APP0092085	2)	Gazette Number: LG	KZNG23-2017-SEP
3)	١D	NO. 78080	M MHLUNGU 15847089 BESTER TAXI ASSOCIATION	4)	Applicant Address: P O BOX 1012 NTUZUMA KWAZULU NATAL	
5)			ence Holder: NOT APPLICABLE APPLICABLE	6)	4360 Existing Licence Hol NOT APPLICABLE	der Address:
7)	Ту	pe of appli	ication: NEW OPERATING LICENCE	8)	Operating Licence N	umber: NOTAVAILABLE
9)	Ve	hicle Type	: MINIBUS TAXI	10)	1 X 9-16 (SEATED) +	0 (STANDING)
11)			ATER NORTH			
12.1		CONNAU LEOPOLD THE TAXI	RANK, CORNER OF NTUZUMA ACCESS R GHT BRIDGE, UMGENI ROAD, SOLDIER'S W STREET, RIGHT INTO WARWICK AVENUE RANK ON ETNA LANE.	AY TA	AXI RANK, ALTERNAT PROCEED TURNING L	VELY, RIGHT INTO EFT INTO ETNA LANE TO
		INTO ALB (M25), RIC	NA LANE TAXI RANK (421), LEFT INTO WAR ERT STREET, INTO UMGENI ROAD, INTO N GHT INTO NTUZUMA ACCESS ROAD AND P NA LANE TAXI RANK (421), LEFT INTO WAR	IORTH ROCE	I COAST ROAD, INTO ED TO BESTERS TAX	KWAMASHU HIGHWAY I RANK, RANK 403.
		INTO MAF	RKET ROAD, RIGHT INTO LEOPOLD STREE TI JUNCTION, N2 NORTH, KWAMASHU HIG ERS TAXI RANK, RANK 403.	T, INT	O CANONGATE ROAD	, INTO THE N3,
		LEFT INT	NA LANE TAXI RANK, RANK 421, LEFT INTC O ALBERT STREET, INTO UMGENI ROAD, S) STREET, INTO CANNOGATE ROAD, INTO	OLDI	ERS WAY, INTO FIELD	STREET, LEFT INTO
12.2	!	FROM BE (KWAMAS INTO INAI ROAD, IN RESTRIC		er of ito th ight i nk nc	NTUZUMA ACCESS R HE OFF-RAMP TO INAI NTO NORTH COAST F D.370 ON SOLDIER'S V	NDA ROAD (M21), LEFT ROAD, INTO UMGENI VAY.
		ALTERNA UMGENI F	ING UP PASSENGERS ON UMGENI ROAD (I TIVELY ROAD, RIGHT INTO LEOPOLD STREET, RIG LEFT TO ETNA LANE TAXI RANK, RANK NO	HT IN	TO WARWICK AVENU	,
12.3	;	BESTERS	TO RANK 421 VIA M19, UMGENI ROAD ANI	D POI	NT ROAD.	
	FROM BESTERS TAXI RANK (RANK NO.403), CORNER OF NTUZUMA ACCESS ROAD AND M25 (KWAMASHU HIGHWAY), TO THE N2, LEFT INTO INANDA ROAD OFF-RAMP, LEFT INTO UMGENI ROAD (M19), ALONG THE M19, LEFT INTO ARGYLE ROAD, RIGHT INTO BRICKHILL ROAD, INTO POINT ROAD, RIGHT INTO BAY TERRACE, RIGHT INTO STANGER STREET, LEFT INTO ORDNANCE ROAD, LEFT INTO SOLDIER'S WAY, RIGHT INTO QUEEN STREET, RIGHT INTO FIELD STREET AND PROCEED TO SOLDIER'S WAY TAXI RANK.					
		ALTERNA	TIVELY.			
		ORDNAN(AND PRO	CE ROAD, INTO LEOPOLD STREET, RIGHT CEED TO ETNA LANE TAXI RANK, RANK NG TERNATIVES.			
		RESTRIC	TION: {NO PICKING UP PASSENGERS ON U	JMGE	NI ROAD (M19) AND IN	ANDA ROAD (M21).

		transport Department: Transport Province of KwaZulu-Natal		GAZETTE LGKZNG23-2017-SEP REGION: ALL
12.4	BESTER	TO RANK 421 VIA PHOENIX II	NDUSTRIAL PARK	
	(KWAMA) DRIVE TO	SHU HIGHWAY), INTO INDUST O JUNCTION WITH M25, M25 B	.403), CORNER OF NTUZUMA ACCE RIAL PARK ROAD, RIGHT INTO ABE ECOMING R102 AND PROCEED AL AS PER ALTERNATIVES 1, 2 AND 3	ERDARE DRIVE INTO HUNSLET
12.5	INNERCI	RCLE -AREA 3		
	ROAD, LI THANGO	EFT INTO BUNGEZI ROAD, RIC	OF NTUZUMA ACCESS ROAD AND GHT INTO NTETHE ROAD, RIGHT IN LEFT INTO MZOMUSHA ROAD, RIG XI RANK.	TO LWEMBU ROAD, INTO
	INNER C	IRCLE - AREA 4 – OVERSPILL	AREA	
	ACCESS	ROAD, LEFT AT THE TRAFFIC ALONG VEZI ROAD, TURN RIG	OF NTUZUMA ACCESS ROAD AND CIRCLE INTO VEZI ROAD AND PRO GHT INTO NTUZUMA ACCESS ROAD	DCEED TO OVERSPILL AREA,
	INNERCI	RCLE - AREA 1 - MADLALA RC	AD	
	INTO MA	DLALA STREET, RIGHT INTO () INTO MADLALA STREET, LEF	A ACCESS ROAD AND M25, NTUZU MTHOMBE ROAD AND RETURN INT T INTO NTUZUMA ACCESS ROAD A	O ZABALAZA STREET AND
12.6		ESTER TAXI RANK LEFT TO N CITY INTERMODAL FACILITY.	TUZUMA ACCESS ROAD LEFT TO F	RAILWAY ROAD PROCEED TO

		transport Department: Transport Province of KwaZulu-Natal		GAZETTE LGKZNG23-2017-SEP REGION: ALL
1)	Application I	Number: APP0092088	2)	Gazette Number: LGKZNG23-2017-SEP
3)	Applicant: S ID NO. 74110	MDIMA	4)	Applicant Address: 25 DUNBAR ROAD MAYVILLE KWA-ZULU NATAL 4091
5)	Existing Lice ID NO. NOT A	ence Holder: NOT APPLICABLE APPLICABLE	6)	Existing Licence Holder Address: NOT APPLICABLE
7)	Type of appl	ication: NEW OPERATING LICENCE	8)	Operating Licence Number: NOTAVAILABLE
9)	Vehicle Type	: MINIBUS TAXI	10)	1 X 9-16 (SEATED) + 0 (STANDING)
11)	Region: DUR	BAN CENTRAL		
12.1	ALTERNA FROM RA BELLAIR ROAD, LE INTO AN STREET F SOLDIER ALTERNA FROM RA FRANCOI GALE STF LEFT INTO WEST ST	JOURNEY- FROM RANK NO. 70 (DURBAR R P) INK NO.70 ON DURBAR ROAD, ALONG DUN ROAD, RIGHT INTO JAN SMUTS HIGHWAY, FT INTO AN ONRAMP TO THE WESTERN F OFF-RAMP T BEREA ROAD NORTH, RIGHT IUTH, INTO BEREA ROAD, INTO WEST STRI RIGHT INTO VICTORIA STREET TO THE ENI S 'WAY BUS RANK. ITIVE - ROUTE INK NO.70 ON DUNBAR ROAD ALONG DUNI S ROAD, LEFT INTO UMBILO ROAD [RIGHT REET, RIGHT INTO MOORE ROAD, LEFT IN O CANONGATE ROAD AND PROCEED TO C	IBAR I LEFT REEV INTO EET L D OF I BAR F INTO TO WA CANON	ROAD, LEFT INTO BOOTH ROAD INTO D BEREA ROAD INTO WEST STREET OR INTO ARWICK AVENUE {ALONG WARWICK AVENUE, NGATE SOUTH TAXI RANK} OR {RIGHT INTO QUEEN STREET, RIGHT INTO VICTORIA STREET
	RESTRIC	TED FROM PICKING UP ALONG BEREA RO	AD SC	OUTH AND WEST STREET

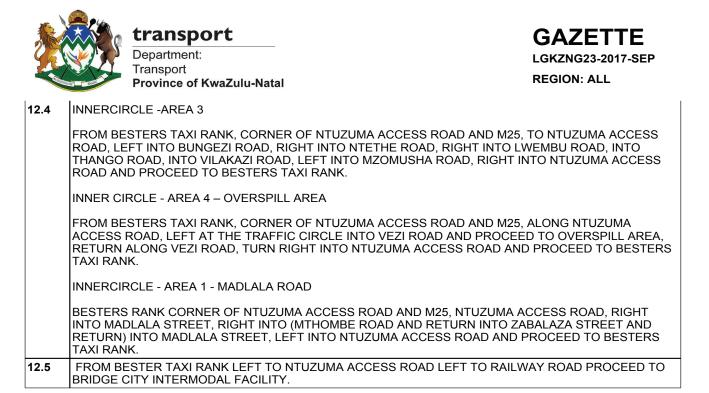
		transport Department: Transport Province of KwaZulu-Natal	GAZETTE LGKZNG23-2017-SEP REGION: ALL
12.2	ENSIMBI	NI (PUTNEY PLACE) TO DURBAN (VICTORIA STREET TAXI STOP).	
	PLACE/ST DUNBAR HIGHWAY WESTERN NORTH, F INTO WES	E STARTING POINT AT THE INTERSECTION OF NUBIAN AVENUE AND CAFFORD CRESCENT, ALONG NUBIAN AVENUE, LEFT INTO BOROUG ROAD, RIGHT INTO WIGGINS ROAD, LEFT INTO BELLAIR ROAD, RIGH / LEFT INTO BRICKFIELD ROAD, LEFT INTO RANDLES ROAD, LEFT IN N FREEWAY (N3)EASTBOUND, ALONG THE N3, LEFT INTO AN OFF-RA RIGHT INTO BOTANIC GARDENS ROAD, LEFT INTO BEREA ROAD SOL ST STREET, LEFT INTO FIELD STREET, LEFT INTO QUEENS STREET, TO THE END POINT OF VICTORIA STREET OPPOSITE SOLDIER'S WAY	H ROAD, LEFT INTO IT INTO JAN SMUTS TO AN ON-RAMP TO THE MP TO BEREA ROAD ITH, INTO BEREA ROAD RIGHT INTO VICTORIA
	ALTERNA	ATIVE	
	PLACE/ST DUNBAR INTO BER WARWICH CANONG/ QUEEN S SOLDIER' (CANONG AVENUE / ROAD, LE WESTERM NORTH, II	THE STARTING POINT AT THE INTERSECTION OF NUBIAN AVENUE AND TAFFORD CRESCENT, ALONG NUBIAN AVENUE, RIGHT INTO BOROUG ROAD, LEFT INTO BOOTH ROAD, INTO FRANCOIS ROAD, LEFT INTO EA ROAD INTO WEST STREET OR INTO GALE STREET, RIGHT INTO I (AVENUE {ALONG WARWICK AVENUE, LEFT INTO CANONGATE ROA ATE SOUTH TAXI RANK} OR RIGHT INTO WEST STREET} LEFT INTO F TREET, RIGHT INTO VICTORIA STREET TO THE END POINT ON VICTO S WAY BUS RANK. INWARD JOURNEY - FROM ENSIMBINI (PUTNEY F FATE SOUTH TAXI RANK)FROM THE STARTING POINT AT THE INTERS AND PUTNEY PLACE/STAFFORD CRESCENT, ALONG NUBIAN AVENU FT INTO DUNBAR ROAD, RIGHT INTO WIGGINS ROAD, LEFT INTO AN N FREEWAY(N3), EASTBOUND, ALONG THE N3, LEFT INTO AN OFF-RA NTO OLD DUTCH ROAD, RIGHT INTO MARKET ROAD, RIGHT INTO LEF ATE ROAD AND PROCEED TO THE END POINT AT CANONGATE ROAD	GH ROAD, RIGHT INTO UMBILO ROAD (RIGHT MOORE ROAD, LEFT INTO D AND PROCEED TO IELD STREET, LEFT INTO ORIA STREET OPPOSITE PLACE) TO DURBAN SECTION OF NUBIAN JE, LEFT INTO BOROUGH ON-RAMP TO THE AMP TO BEREA ROAD OPOLD STREET, INTO
	RESTRIC	TED FROM PICKING UP ALONG BEREA ROAD SOUTH AND WEST STR	EET.
	RETURN		
	ROAD, IN ROAD, LE RIGHT IN NUBIAN A PUTNEY F	NONGATE SOUTH TAXI RANK (DURBAN) TO: ENSIMBINI (PUTNEY PL. TO THE WESTERN FREEWAY, (N3), WESTBOUND LEFT INTO AN OFF- FT INTO BRICKFIELD ROAD, RIGHT INTO JAN SMUTS HIGHWAY, LEF TO WIGGINS ROAD, LEFT INTO DUNBAR ROAD, RIGHT INTO BOROUC VENUE AND PROCEED TO THE END POINT AT THE INTERSECTION OF PLACE AND STAFFORD CRESCENT. JOURNEY - FROM VICTORIA STREET TAXI STOP TO STARTING POINT	RAMP TO BRICKFIELD T INTO BELLAIR ROAD, GH ROAD, RIGHT INTO OF NUBIAN AVENUE AND

		transport Department: Transport Province of KwaZulu-Natal	I	GAZETTE LGKZNG23-2017-SEP REGION: ALL
12.3	VIEW RC UMKUBA ROAD, A BELLAIR ROAD, LI INTO AN	DAD, LEFT INTO SUNDERLAN AN DRIVE, RIGHT INTO RID ND PROCEED ALONG BELLA ROAD, RIGHT INTO JAN SM EFT INTO AN ON-RAMP TO T OFF-RAMP TO BEREA ROAI	ALONG DUNBAR ROAD, CROSS OVE ID ROAD, LEFT INTO UMKUBAAN DE GE VIEW ROAD, RIGHT INTO BOOTH AIR ROAD TO THE RANK ON BELLAI UTS HIGHWAY, LEFT INTO BRICKFII THE WESTERN FREEWAY (N3), EAS D NORTH INTO OLD DUTCH ROAD, F D CANONGATE SOUTH TAXI RANK.	RIVE, RETURN ALONG I ROAD, LEFT INTO BELLAIR R ROAD, AND PROCEED ALONG ELD ROAD, LEFT INTO RANDLES TBOUND, ALONG THE N3, LEFT
	WEST ST	ITO BOTANIC GARDENS RO. IREET, LEFT INTO FIELD STI END POINT ON VICTORIA ST	AD, LEFT INTO BEREA ROAD SOUTI REET, LEFT INTO QUEEN STREET, F REET OPPOSITE SOLDIERS WAY B	RIGHT INTO VICTORIA STREET
	MANORS FROM PI STREET, WESTBO JAN SMU ROAD, A INTO GA AVENUE	CTORIA STREET TAXI STOP S. CK UP POINT ON VICTORIA , LEFT INTO LEOPOLD STRE DUND, LEFT INTO AN OFF-RA JTS HIGHWAY, LEFT INTO BI LONG DUNBAR ROAD AND F LE STREET, RIGHT INTO MC	TO STARTING POINT: RANK NO: 70 STREET, RIGHT INTO QUEEN STRE ET, INTO CANONGATE ROAD INTO MP TO BRICKFIELD ROAD, LEFT IN ELLAIR ROAD, RIGHT INTO WIGGINS PROCEED TO RANK NO: 70 DUNBAR OORE ROAD, LEFT INTO WARWICK A OAD AND PROCEED TO CANONGAT	ET, RIGHT INTO RUSSEL THE WESTERN FREEWAY (N3), TO BRICKFIELD, RIGHT INTO S ROAD, LEFT INTO DUNBAR R. AVENUE, [ALONG WARWICK
	FROM CA WESTBO JAN SMU RIDGE V UMKUBA	ANONGATE SOUTH TAXI RA DUND, LEFT INTO CANONGA JTS HIGHWAY, LEFT INTO BE IEW ROAD, LEFT INTO SUNE	NK, INTO CANONGATE ROAD, INTO TE ROAD, INTO AN OFF-RAMP TO B ELLAIR ROAD PROCEED LEFT INTO DERLAND ROAD, LEFT INTO UMKUB GE VIEW ROAD, ACROSS BOOTH RO BAR ROAD.	RICKFIELD ROAD, RIGHT INTO BOOTH ROAD, LEFT INTO BAAN DRIVE, RETURN ALONG
12.4	FROM R FROM RA BELLAIR ROAD, LI LEFT INT ROAD, R PROCEE CANONG CATO MA OFF-RAM LEFT INT ROAD AN TAXI STO VICTORI STREET, OFF-RAM LEFT INT	ANK NO.70 (DUNBAR ROAD ANK NO.70 ON DUNBAR ROAD ANK NO.70 ON DUNBAR ROA ROAD, RIGHT INTO JAN SM EFT INTO AN ON-RAMP TO T TO AN OFF-RAMP TO BEREA IGHT INTO MARKET ROAD, I D TO THE END POINT AT CA GATE ROAD SOUTH TAXI RAI ANOR. INTO CANONGATE ROAD, LE TO BELLAIR ROAD, RIGHT IN ND PROCEED TO RANK NO:7 OP TO STARTING POINT: RA A STREET, RIGHT INTO QUE INTO CANONGATE ROAD, LE INTO CANONGATE ROAD, LE) CATO MANOR TO DURBAN (CANO AD, ALONG DUNBAR ROAD, RIGHT I UTS HIGHWAY, LEFT INTO BRICKFII THE WESTERN FREEWAY, (N3), EAS ROAD NORTH, ALONG BEREA ROA RIGHT INTO LEOPOLD STREET, INT ANONGATE SOUTH TAXI RANK. RET NK (DURBAN) TO STARTING POINT: DAD, INTO WESTERN FREEWAY (N3 EFT INTO BRICKFIELD ROAD, RIGHT TO WIGGINS ROAD, LEFT INTO DUN 70 ON DUNBAR ROAD. RETURN JOU NK NO:70 (DUNBAR ROAD) CATO M. EEN STREET, RIGHT INTO RUSSEL S NTO THE WESTERN FREEWAY (N3) EFT INTO BRICKFIELD ROAD, RIGHT TO WIGGINS ROAD, LEFT INTO DUN 2000 N DUNBAR ROAD, RET INTO BRICKFIELD ROAD, RIGHT TO WIGGINS ROAD, LEFT INTO DUN	NTO WIGGINS ROAD, LEFT INTO ELD ROAD, LEFT INTO RANDLES STBOUND, (N3), ALONG THE N3, AD NORTH, INTO OLD DUTCH O CANONGATE ROAD AND URN JOURNEY - FROM RANK NO:70 (DURBAR ROAD) 3), WESTBOUND, LEFT INTO AN F INTO JAN SMUTS HIGHWAY, NBAR ROAD, ALONG DUNBAR RNEY - FROM VICTORIA STREET ANOR.FROM PICK UP POINT ON STREET, LEFT INTO LEOPOLD WESTBOUND, LEFT INTO AN F INTO JAN SMUTS HIGHWAY,

		transport Department: Transport Province of KwaZulu-Natal		GAZETTE LGKZNG23-2017-SEP REGION: ALL
1)	Applicatio	Number: APP0092089	2)	Gazette Number: LGKZNG23-2017-SEP
3)	Applicant: ID NO. 660	NP ZUNGU 9285260081 n: BESTER TAXI ASSOCIATION	4)	Applicant Address: 569 SIHLE MBONGWA WALK MOUNT ROYAL PHOENIX KWA-ZULU NATAL 4068
5)		cence Holder: NOT APPLICABLE I APPLICABLE	6)	Existing Licence Holder Address: NOT APPLICABLE
7)	Type of ap	plication: NEW OPERATING LICENCE	8)	Operating Licence Number: NOTAVAILABLE
9)	Vehicle Ty	pe: MINIBUS TAXI	10)	1 X 9-16 (SEATED) + 0 (STANDING)
11)	Region: G	REATER NORTH		
12.1	CONNA LEOPO THE TA	UGHT BRIDGE, UMGENI ROAD, SOLDIER'S V LD STREET, RIGHT INTO WARWICK AVENUE XI RANK ON ETNA LANE.	VAY T AND	PROCEED TURNING LEFT INTO ETNA LANE TO
	INTO AI		IORTH	(AVENUE, RIGHT INTO ALICE STREET, LEFT I COAST ROAD, INTO KWAMASHU HIGHWAY EED TO BESTERS TAXI RANK, RANK 403.
	INTO M SPAGH	ARKET ROAD, RIGHT INTO LEOPOLD STREE	T, INT	X AVENUE, RIGHT INTO ALICE STREET, RIGHT TO CANONGATE ROAD, INTO THE N3, Y (M25), RIGHT INTO NTUZUMA ACCESS ROAD
	LEFT IN	TO ALBERT STREET, INTO UMGENI ROAD, S	SOLDI	RWICK AVENUE, RIGHT INTO ALICE STREET, ERS WAY, INTO FIELD STREET, LEFT INTO ID PROCEED AS PER SECOND ALTERNATIVE.
12.2	FROM E (KWAM, INTO IN ROAD, RESTR NO PIC ALTERI UMGEN	ANDA ROAD, INTO SEA COW LAKE ROAD, R NTO SOLDIER'S WAY AND PROCEED TO RA	ER OF NTO TH IGHT NK NO M19) M19)	NTUZUMA ACCESS ROAD AND M25 HE OFF-RAMP TO INANDA ROAD (M21), LEFT INTO NORTH COAST ROAD, INTO UMGENI D.370 ON SOLDIER'S WAY. AND INANDA ROAD (M21). ITO WARWICK AVENUE AND PROCEED
12.3		RS TO RANK 421 VIA M19. UMGENI ROAD AN		
	FROM F (KWAM (M19), A RIGHT SOLDIE SOLDIE ALTERI ORDNA AND PF	LONG THE M19, LEFT INTO ARGYLE ROAD, NTO BAY TERRACE, RIGHT INTO STANGER R'S WAY, RIGHT INTO QUEEN STREET, RIGH R'S WAY TAXI RANK. JATIVELY. NCE ROAD, INTO LEOPOLD STREET, RIGHT	NDA I RIGH STRE IT INT	ROAD OFF-RAMP, LEFT INTO UMGENI ROAD T INTO BRICKHILL ROAD, INTO POINT ROAD, ET, LEFT INTO ORDNANCE ROAD, LEFT INTO TO FIELD STREET AND PROCEED TO
	RESTR	CTION: {NO PICKING UP PASSENGERS ON	UMGE	NI ROAD (M19) AND INANDA ROAD (M21).

		transport Department: Transport Province of KwaZulu-Natal		GAZETTE LGKZNG23-2017-SEP REGION: ALL
12.4	BESTER	TO RANK 421 VIA PHOENIX	NDUSTRIAL PARK	
	(KWAMAS DRIVE TO	SHU HIGHWAY), INTÒ INDUS) JUNCTION WITH M25, M25	D.403), CORNER OF NTUZUMA ACCESS TRIAL PARK ROAD, RIGHT INTO ABERE BECOMING R102 AND PROCEED ALON N AS PER ALTERNATIVES 1, 2 AND 3 AB	DARE DRIVE INTO HUNSLET G THE SAME ROUTE AS SET
12.5	INNERCIE	RCLE -AREA 3		
	ROAD, LE THANGO	EFT INTO BUNGEZI ROAD, RI	R OF NTUZUMA ACCESS ROAD AND M2 GHT INTO NTETHE ROAD, RIGHT INTO 9, LEFT INTO MZOMUSHA ROAD, RIGHT AXI RANK.	LWEMBU ROAD, INTO
	INNER CI	RCLE - AREA 4 – OVERSPILL	AREA	
	ACCESS	ROAD, LEFT AT THE TRAFFI ALONG VEZI ROAD, TURN R	R OF NTUZUMA ACCESS ROAD AND M2 C CIRCLE INTO VEZI ROAD AND PROCI IGHT INTO NTUZUMA ACCESS ROAD A	EED TO OVERSPILL AREA,
	INNERCIE	RCLE - AREA 1 - MADLALA RO	DAD	
	INTO MAI	DLALA STREET, RIGHT INTO INTO MADLALA STREET, LE	A ACCESS ROAD AND M25, NTUZUMA (MTHOMBE ROAD AND RETURN INTO) FT INTO NTUZUMA ACCESS ROAD ANI	ZABALAZA STREET AND
12.6	-	ESTER TAXI RANK LEFT TO N CITY INTERMODAL FACILITY	NTUZUMA ACCESS ROAD LEFT TO RAI	LWAY ROAD PROCEED TO

		transport Department: Transport Province of KwaZulu-Natal		GAZETTE LGKZNG23-2017-SEP REGION: ALL
1)	Application	Number: APP0092091	2)	Gazette Number: LGKZNG23-2017-SEP
3)	ID NO. 600	MM DANISA 7015980088 n: BESTER TAXI ASSOCIATION	4)	Applicant Address: 10 IMFINGO GROVE KWAMASHU KWAZULU NATAL
				4360
5)		cence Holder: NOT APPLICABLE I APPLICABLE	6)	Existing Licence Holder Address: NOT APPLICABLE
7)	Type of ap	plication: NEW OPERATING LICENCE	8)	Operating Licence Number: NOTAVAILABLE
9)	Vehicle Ty	pe: MINIBUS TAXI	10)	1 X 9-16 (SEATED) + 0 (STANDING)
11)	Region: G	REATER NORTH		
12.1	CONNA LEOPO THE TA FROM E INTO AI (M25), F FROM E INTO M SPAGH TO BES FROM E LEFT IN LEOPO	UGHT BRIDGE, UMGENI ROAD, SOLDIER'S M LD STREET, RIGHT INTO WARWICK AVENUE XI RANK ON ETNA LANE. ETNA LANE TAXI RANK (421), LEFT INTO WA BERT STREET, INTO UMGENI ROAD, INTO I RIGHT INTO NTUZUMA ACCESS ROAD AND F ETNA LANE TAXI RANK (421), LEFT INTO WA ARKET ROAD, RIGHT INTO LEOPOLD STREE ETTI JUNCTION, N2 NORTH, KWAMASHU HIG TERS TAXI RANK, RANK 403. ETNA LANE TAXI RANK, RANK 421, LEFT INTO ITO ALBERT STREET, INTO UMGENI ROAD, S	WAY T E AND RWICH PROCE RWICH ET, INT GHWA O WAF SOLDI N3 AN	PROCEED TURNING LEFT INTO ETNA LANE TO K AVENUE, RIGHT INTO ALICE STREET, LEFT H COAST ROAD, INTO KWAMASHU HIGHWAY EED TO BESTERS TAXI RANK, RANK 403. K AVENUE, RIGHT INTO ALICE STREET, RIGHT TO CANONGATE ROAD, INTO THE N3, Y (M25), RIGHT INTO NTUZUMA ACCESS ROAD RWICK AVENUE, RIGHT INTO ALICE STREET, IERS WAY, INTO FIELD STREET, LEFT INTO ND PROCEED AS PER SECOND ALTERNATIVE.
12.2	FROM E (KWAM, (M19), A RIGHT SOLDIE SOLDIE ALTERM ORDNA AND PF THIRD A	BESTERS TAXI RANK (RANK NO.403), CORNE ASHU HIGHWAY), TO THE N2, LEFT INTO INA ALONG THE M19, LEFT INTO ARGYLE ROAD, NTO BAY TERRACE, RIGHT INTO STANGER R'S WAY, RIGHT INTO QUEEN STREET, RIG R'S WAY TAXI RANK. NATIVELY. NCE ROAD, INTO LEOPOLD STREET, RIGHT	ER OF ANDA I RIGH STRE HT INT HT INT INTO IO.421	NTUZUMA ACCESS ROAD AND M25 ROAD OFF-RAMP, LEFT INTO UMGENI ROAD IT INTO BRICKHILL ROAD, INTO POINT ROAD, ET, LEFT INTO ORDNANCE ROAD, LEFT INTO TO FIELD STREET AND PROCEED TO WARWICK AVENUE, LEFT INTO ETNA LANE AND RETURN AS PER FIRST, SECOND AND
12.3	BESTE	R TO RANK 421 VIA PHOENIX INDUSTRIAL F	PARK	
	(KWAM		ROAD, 102 AN	RIGHT INTO ABERDARE DRIVE INTO HUNSLET ND PROCEED ALONG THE SAME ROUTE AS SET



		transport Department: Transport Province of KwaZulu-Natal		GAZETTE LGKZNG23-2017-SEP REGION: ALL
1)		Number: APP0092094	2)	Gazette Number: LGKZNG23-2017-SEP
3)	ID NO. 51050	GRANGE AND WESTGATE TAXI	4)	Applicant Address: 38 ERNEST TOOTH RD SCOTTSVILLE PIETERMARITZBURG 3201
5)		ence Holder: NOT APPLICABLE APPLICABLE	6)	Existing Licence Holder Address: NOT APPLICABLE
7)	Type of appl	ication: NEW OPERATING LICENCE	8)	Operating Licence Number: NOTAVAILABLE
9)	Vehicle Type	: MINIBUS TAXI	10)	1 X 9-16 (SEATED) + 0 (STANDING)
11)	Region: UMC	GUNGUNDLOVU		
12.1	ROAD, RI TRELAWI ROAD, IN INTO CHI FROM CI STREET,	GHT INTO CORBETT, LEFT INTO JEFFRIES NEY ROAD, LEFT INTO RICHMOND ROAD, I	ROA NTO A KET S TREE RIGHT ROAE	ALEXANDRA ROAD, LEFT INTO COLLEGE STREET, LEFT INTO RETIEF STREET, LEFT T TO CITY TERMINUS. T INTO LOOP STREET, LEFT INTO WEST D, INTO RICHMOND ROAD, RIGHT INTO
12.2	LEFT INT INTO EUC INTO EDE CHURCH FROM CI	O LANGENHOVEN ROAD, RIGHT INTO ARU GENE MARAIS ROAD, RIGHT INTO SHERWO ENDALE ROAD, RIGHT INTO LONGMARKET STREET, LEFT INTO OLD MARKET TO CIT ^V TY TERMINUS INTO COMMERCIAL ROAD, F	im Ro Dod F Stre Y Ter Right	INTO LOOP STREET, LEFT INTO EDENDALE
	· · · ·	GHT INTO DEVONSHIRE, INTO EUGENE M.		
12.3	HARTFOR ROAD, LE LONGMA BOSHOF	EFT INTO BARNSLEY RETURN TO CAMPS E RKET STREET, LEFT TO RETIEF STREET, L STREET, RIGHT INTO CHURCH STREET,	D, INT DRIFT, LEFT I LEFT	TO PENTRITCH ROAD, LEFT INTO CAMPS DRIFT , RIGHT INTO EDENDALE ROAD, RIGHT INTO
	LEFT INT RIGHT IN TO TERM TO WHITI ROAD, LE EDENDAI PIETERM MARKET	O CAMPS DRIFT ROAD, RIGHT INTO BARN TO PENTRITCH ROAD INTO SLANGSPRUIT INUS AT WHITE / TURNBULL ROAD. E ROAD, LEFT INTO HARTFORD ROAD, RIG FT INTO CAMPS DRIFT ROAD, LEFT INTO LE ROAD, RIGHT INTO LONGMARKET STRE ARITZ STREET, LEFT INTO BOSHOFF STRI ROAD TO CITY TERMINUS.	SLEY , LEF BHT IN BARN EET, L EET, F	ROAD, RETURN TO CAMPS DRIFT ROAD, T INTO HARTFORD, RIGHT INTO WHITE ROAD NTO SLANGSPRUIT ROAD, INTO PENTRITCH ISLEY RETURN TO CAMPS DRIFT, RIGHT INTO LEFT TO RITIEF STREET, LEFT INTO RIGHT INTO CHURCH STREET, LEFT INTO OLD
	LEFT INT RIGHT IN	O CAMPS DRIFT ROAD, RIGHT INTO BARN	SLEY	FINTO LOOP STREET, LEFT INTO EDENDALE, ROAD, RETURN TO CAMPS DRIFT ROAD, T INTO HARTFORD, RIGHT INTO WHITE ROAD

	transport Department: Transport Province of KwaZulu-Natal	GAZETTE LGKZNG23-2017-SEP REGION: ALL
12.4	5. SLANGSPRUIT TO CITY TERMINUS (PMB).	
	INBOUND ROUTE:FROM SLANGSPRUIT TERMINUS AT MATHUNG/ INTO BAKEWELL ROAD, LEFT INTO TURNBULL ROAD, INTO WHITI RETURN TO TURNBULL ROAD, RIGHT INTO BAKEWELL ROAD, RIG PENTRICH ROAD LEFT INTO CAMPS DRIFT ROAD, RIGHT INTO EL STREET, LEFT INTO RETIEF STREET, LEFT INTO CHURCH STREE CITY TERMINUS.	E ROAD, TO GRANGE SCHOOL, GHT INTO SLANGSPRUIT ROAD, INTO DENDALE, RIGHT INTO LONGMARKET
	OUTBOUND ROUTE: FROM CITY TERMINUS INTO COMMERCIAL F LEFT INTO EDENDALE ROAD, LEFT INTO CAMPS DRIFT ROAD, RIG SLANGSPRUIT ROAD, LEFT INTO BAKEWELL, INTO TURNBULL RO SCHOOL RETURN TO TURNBULL ROAD, INTO BAKEWELL INTO SL MATHUNGA ROAD.	GHT INTO PENTRICH ROAD, INTO DAD, INTO WHITE ROAD, TO GRANGE
12.5	6. RICHMOND CREST TO CITY TERMINUS (PMB).	
	INBOUND ROUTE: FROM SOUTHGATE SHOPPING CENTRE / RICH ROAD, LEFT INTO COLLEGE ROAD, INTO WEST STREET, RIGHT IN RETIEF STREET, LEFT INTO CHURCH STREET, LEFT INTO OLD M	NTO LONGMARKET STREET, LEFT AT
	OUTBOUND ROUTE: FROM CITY TERMINUS INTO COMMERCIAL F INTO WEST STREET, INTO COLLEGE ROAD, RIGHT INTO ALEXANI CORNER MURRAY ROAD AND RETURN TO SOUTHGATE SHOPPIN TERMINUS.	DRA ROAD, INTO RICHMOND ROAD TO
12.6	NAPIERVILLE TO CITY TERMINUS (VIA MAYOR'S WALK).	
	INBOUND ROUTE: FROM TERMINUS AT NEW PRISON PMB INTO E ROY CAMPBELL DR, LEFT INTO LANGENHOVEN ROAD, RIGHT INT CAMPBELL DR, LEFT INTO NEVILLE ROAD, RIGHT INTO NIENABEF LEFT INTO GARDENS ROAD, RIGHT INTO BEVERLEY ROAD, RIGH NEVILLE ROAD, RIGHT INTO MAYOR'S WALK, INTO BERG STREET INTO PIETERMARITZ STREET, LEFT INTO BOSHOFF, RIGHT INTO TO CITY TERMINUS.	O ARUM ROAD LEFT INTO ROY R ROAD, LEFT INTO NEVILLE ROAD, T INTO LAFFAN ROAD, LEFT INTO , RIGHT INTO RETIEF STREET, RIGHT
	OUTBOUND ROUTE:	
	FROM CITY TERMINUS INTO COMMERCIAL ROAD, RIGHT INTO LO ROAD, RIGHT INTO DEVONSHIRE ROAD, INTO EUGENE MARAIS F PMB.	

		transport Department: Transport Province of KwaZulu-Natal	GAZETTE LGKZNG23-2017-SEP REGION: ALL
12.7	7. FRANC	E/NANAZANE/MPUMELELO.	
	SERVICE ROUTE: V (NANAZA (RICHMO	: FROM GRANGE TERMINUS-OFF WHITE TURNBULL (KPR0160) TO CI (KPC0003). VHITE, TURNBULL, BAKEWELL, SIKHUMBUSO NGWENYA (SLANGSPR NE AREA),CORBETT, JORDAAN, UNNAMED (MPUMELELO AREA),ROU ND)FOXHILL, RETURN REGGIE HADEBE(RICHMOND),ALEXANDRA, CO BALELE(LONGMARKET)RETIEF, PIETERMARITZ, BOSHOFF, CHURCH,	UIT),UNNAMED ROAD ITE 9CREGGIE HADEBE DLLEGE, WEST,
	TURNBUL ROOUTE: ALEXAND (RICHMO) 9C,UNNA	ND: FROM:CITY TERMINAL-BUS TAXI SERVICE (KPC0003) TO GRANGI LL (KPR0160) CHIEF ALBERT LUTHULI(COMMERCIAL),JABU NDLOVU(LOOP),WES RA, REGGIE HADEBE(RICHMOND), FOXHILL, RETURN REGGIE HADE ND),ROUTE9C,UNNAMED ROADS(FRANCE AREA)ROUTE9C ROUTE 7 MDE ROAD(MPUMELELO AREA)SIKHUMBUZONGWENYA (SLANGSPR LL WHITE.	ST, COLLEGE, BE RETURN ROUTE
	ALTERNA	TE ROUTINGS.	
	(SLANGS (MPUMEL 9C REGG	, TURNBULL, BAKEWELL, SIKHUMBUZO NGWENYA(SIKHUMBUZO NG PRUIT),UNNAMED ROAD (NANAZANE AREA),CORBETT, JORDAAN, UN ELO AREA, ROUTE 9C,ROUTE 7 RETURN ROUTE 9C,UNNAMED ROAL IE HADEBE(RICHMOND)FOXHILL, RETURN REGGIE HADEBE(RICHMO DURBAN),LANGALIBALELE(LONGMARKET) RETIEF, PIETERMARITZ, BO	INAMED ROADS DS(FRANCE AREA),ROUTE IND) ALEXANDRA, ALAN
	(RICHMO AREA) R	ND: ALBERT LUTHULI(COMMERCIAL),ALAN PATON (DURBAN)ALEXANDR/ ND), FOXHILL, RETURN REGGIE HADEBE (RICHMOND),ROUTE 9C,UN OUTE 9C,ROUTE 7,RETURNROUTE 9C, UNNAMED ROADS(MPUMELEI A(SLANGSPRUIT) BAKEWELL, TURNBULL, WHITE.	NAMED ROADS(FRANCE
	NONE	TIONS CONDITIONS S AGAINST GRANGE &WESTGATE TAXI ASSOCIATION	

			transport Department: Transport Province of KwaZulu-Natal		GAZETTE LGKZNG23-2017-S REGION: ALL	
1)	۸n		lumber: APP0092096	2)	Gazette Number: LGKZNG23-2017-SEP	
3)	Ap ID	plicant: N\ NO. 80122	N HLELA	4)	Applicant Address: 105 GOQO STREET UMLAZI T/SHIP DURBAN KWA-ZULU NATAL 4000	
5)			nce Holder: NOT APPLICABLE APPLICABLE	6)	Existing Licence Holder Address: NOT APPLICABLE	
7)	Ту	pe of appli	cation: NEW OPERATING LICENCE	8)	Operating Licence Number: NOTAVAILA	BLE
9)		•••	: MINIBUS	10)	1 X 0 (SEATED) + 14 (STANDING)	
<u> </u>		gion: NINC				
12.1		TOWARDS OF PASSE NKONKA	PINGO RANK ON JADWAT STREET, RIGHT (S MALUKAZI TOWNSHIP. AFTER PASSING M ENGERS GOING TO FOLWENI, PASSING EM RESERVE, DODOZA RESERVE, FOLWENI G THA ROAD, INTO FOLWENI TAXI RANK AND	MBHO 1ATSH GARAC	DKODWENI BRIDGE, DROPPING AND PICH HENI AMHLOPHE, NSIMBINI, POLICE STA GE, FOLWENI POLICE STATION, TURN LE	king Tion,
12.2		2. FOLWE	NI TO JACOBS.			
		RIGHT M3 CENTRE, AIRPORT, ROAD, TU BLUFF RC ROAD, IN RIGHT IN PROSPEC	LWENI TAXI RANK ON NDABEZITHA ROAD, 55, TURN LEFT TO OLD MAIN ROAD, INTO JI TURN RIGHT TO PROSPECTON ROAD, TUF LEFT INTO INKOSI ALBERT LUTHULI HIGH IRN LEFT LANSDOWNE ROAD, RIGHT LERV DAD, TURN RIGHT BLAFOUR ROAD, PROCE TO JACOBS ROAD, TURN AROUND AT THE TO QUALITY STREET, LEFT M4 / INKOSI ALE CTON ROAD, LEFT OLD MAIN ROAD, RIGHT	EFFEI RN LE WAY, VICK I ED S M4 IN BERT	ELS ROAD, INTO WILCOX ROAD, PASS TR. EFT INTO N2, PASS DURBAN INTERNATIO , TURN OFF MEREWENT, RIGHT DURANT ROAD, LEFT CHAMBERLAIN ROAD, LEFT STRAIGHT THEN TURN LEFT INTO TEAKW NTERCHANGE, BACK ALONG BALFOUR R TUTHULI HIGHWAY, LEFT N2, RIGHT	ADE NAL A OOD OAD,
12.3		3. FOLWE	NI TO PROSPECTON.			
		PROCEED	APPROVED TAXI RANK IN FOLWENI, PROC ALONG M35, LEFT INTO OLD MAIN ROAD, YOTA COMPANY, TURN LEFT TO THE AVEN I ROAD, RIGHT JADWAT STREET, TO AN AF	TURI IUE E	N RIGHT JEFFELS ROAD, INTO JOYNER F EAST, TURN RIGHT PROSPECTON ROAD,	ROAD,
12.4		FROM FO ROAD, TU MBHOKOI AMANZIM ALONG R	NI TO WINKELSPRUIT. LWENI TAXI RANK, PROCEED ALONG NDAI IRN RIGHT JEFFELS ROAD, INTO JOYNER F DWENI BRIDGE, PASS ATHLONE PARK, KIN TOTI, WARNER BEACH, DOONSIDE, TURN 102, BECOMING KINGSWAY, INTO PROSPE STREET INTO RANK.	ROAD IGSW AROL	D, TURN RIGHT INTO KINGŚWAY, OVER /AY HOSPITAL, PROCEED ALONG R102, F UND AT THE WINKELSPRUIT TESTING CE	PASS
12.5		FROM ISII PASSING NKONKA SCHOOL,	ODO RESERVE TO ISIPINGO PINGO TAXI RANK ON JADWAT STREET, TU MALUKAZI TOWNSHIP, PROCEED ALONG I RESERVE, NSIMBINI POLICE STATION, TUF TURN LEFT INTO ENHLE HIGH SCHOOL, TI RANK ON THE SAME ROUTE.	M35, F RN LE	PASSING AMATSHE AMHLOPHE RESERV EFT GOLOKODO HIGHWAY, PASS GOLOK	É, ODO



Department: Transport Province of KwaZulu-Natal

GAZETTE LGKZNG23-2017-SEP

REGION: ALL

12.6 FOLWENI TO DURBAN

STARTING POINT ON D994, PASSING DEPARTMENT OF AGRICULTURE, NJAPHA STORE, ZAMAKAHLE STORE, CHARLES SABLEO HIGH SCHOOL, NATHANIEN HP SCHOOL, TURN RIGHT R603, LEFT M35, LEFT OLD MAIN ROAD, INTO JEFFELS ROAD, INTO WILCOX ROAD, PASS TRADE CENTRE, RIGHT R102/PROSPECTO ROAD, LEFT N2, LEFT INTO M4, LEFT MOORE ROAD, RIGHT WARWICK AVENUE, INTO UNIVERSITY AVENUE AND PROCEED TO THE UNIVERSITY CAR PARK RANK.

RETURN TRIP.

FROM UNIVERSITY AVENUE, TURN RIGHT LANCERS ROAD, LEFT WILLS ROAD, LEFT SYRINGA ROAD, LEFT BEREA ROAD, INTO WEST STREET, RIGHT PARK STREET, INTO M4 / INKOSI ALBERT LUTHULI HIGHWAY, LEFT N2, PASS DURBAN INTERNATIONAL AIRPORT, TURN RIGHT PROSPECTON ROAD, LEFT WILCOX ROAD, INTO JEFFELS ROAD, RIGHT M35, PASSING MALUKAZI TOWNSHIP, AFTER MBHOKODWENI BRIDGE, PICK AND DROP OFF PASSENGERS, LEFT NDABEZITHA ROAD AND RANK AT FOLWENI TAXI RANK.

			transport Department: Transport Province of KwaZulu-Natal		GAZETTE LGKZNG23-2017-SEP REGION: ALL
1)	-	•	Number: APP0092097	2)	Gazette Number: LGKZNG23-2017-SEP
3)	ID	plicant: N\ NO. 80122 sociation:		4)	Applicant Address: 105 GOQO STREET UMLAZI T/SHIP DURBAN KWA-ZULU NATAL 4000
5)			nce Holder: NOT APPLICABLE APPLICABLE	6)	Existing Licence Holder Address: NOT APPLICABLE
7)	Ту	pe of appli	cation: NEW OPERATING LICENCE	8)	Operating Licence Number: NOTAVAILABLE
9)	Ve	hicle Type	: MINIBUS	10)	1 X 14 (SEATED) + 0 (STANDING)
11)	Re	gion: NINC	GIZMU 1		
12.1		TOWARDS OF PASSE NKONKA	S MALUKAZI TOWNSHIP. AFTER PASSING ENGERS GOING TO FOLWENI, PASSING E	MBHC MATSI GARA	MAIN ROAD, TURN RIGHT TO M35, PROCEED OKODWENI BRIDGE, DROPPING AND PICKING HENI AMHLOPHE, NSIMBINI, POLICE STATION, GE, FOLWENI POLICE STATION, TURN LEFT 'URN BACK ON THE SAME ROUTE.
12.2		2. FOLWE	NI TO JACOBS.		
		RIGHT M3 CENTRE, AIRPORT, ROAD, TU BLUFF RC ROAD, IN RIGHT IN PROSPEC	25, TURN LEFT TO OLD MAIN ROAD, INTO TURN RIGHT TO PROSPECTON ROAD, TU , LEFT INTO INKOSI ALBERT LUTHULI HIGI IRN LEFT LANSDOWNE ROAD, RIGHT LER DAD, TURN RIGHT BLAFOUR ROAD, PROC TO JACOBS ROAD, TURN AROUND AT THI TO QUALITY STREET, LEFT M4 / INKOSI AI CTON ROAD, LEFT OLD MAIN ROAD, RIGH	JEFFE JRN LE HWAY, WICK EED S E M4 IN _BERT	STRAIGHT THEN TURN LEFT INTO TEAKWOOD NTERCHANGE, BACK ALONG BALFOUR ROAD,
12.3		3. FOLWE	NI TO PROSPECTON.		
		PROCEED	D ALONG M35, LEFT INTO OLD MAIN ROAD), TURI NUE E) ALONG NDABEZITHA ROAD, TURN RIGHT M35, N RIGHT JEFFELS ROAD, INTO JOYNER ROAD, EAST, TURN RIGHT PROSPECTON ROAD, LEFT OVED RANK AT ISIPINGO.
12.4		4. FOLWE	NI TO WINKELSPRUIT.		
		ROAD, TU MBHOKOI AMANZIM ALONG R	IRN RIGHT JEFFELS ROAD, INTO JOYNER DWENI BRIDGE, PASS ATHLONE PARK, KI	ROAD NGSW I AROL	VAY HOSPITAL, PROCEED ALONG R102, PASS UND AT THE WINKELSPRUIT TESTING CENTRE,
12.5		5. GOLOK	ODO RESERVE TO ISIPINGO		
		PASSING NKONKA SCHOOL,	MALUKAZI TOWNSHIP, PROCEED ALONG RESERVE, NSIMBINI POLICE STATION, TU	M35, I RN LE	RIGHT OLD MAIN ROAD, TURN RIGHT M35, PASSING AMATSHE AMHLOPHE RESERVE, EFT GOLOKODO HIGHWAY, PASS GOLOKODO AROUND AT ANGLICAN CHURCH, RETURN TO



Department: Transport Province of KwaZulu-Natal

GAZETTE LGKZNG23-2017-SEP

REGION: ALL

12.6 FOLWENI TO DURBAN

STARTING POINT ON D994, PASSING DEPARTMENT OF AGRICULTURE, NJAPHA STORE, ZAMAKAHLE STORE, CHARLES SABLEO HIGH SCHOOL, NATHANIEN HP SCHOOL, TURN RIGHT R603, LEFT M35, LEFT OLD MAIN ROAD, INTO JEFFELS ROAD, INTO WILCOX ROAD, PASS TRADE CENTRE, RIGHT R102/PROSPECTO ROAD, LEFT N2, LEFT INTO M4, LEFT MOORE ROAD, RIGHT WARWICK AVENUE, INTO UNIVERSITY AVENUE AND PROCEED TO THE UNIVERSITY CAR PARK RANK.

RETURN TRIP.

FROM UNIVERSITY AVENUE, TURN RIGHT LANCERS ROAD, LEFT WILLS ROAD, LEFT SYRINGA ROAD, LEFT BEREA ROAD, INTO WEST STREET, RIGHT PARK STREET, INTO M4 / INKOSI ALBERT LUTHULI HIGHWAY, LEFT N2, PASS DURBAN INTERNATIONAL AIRPORT, TURN RIGHT PROSPECTON ROAD, LEFT WILCOX ROAD, INTO JEFFELS ROAD, RIGHT M35, PASSING MALUKAZI TOWNSHIP, AFTER MBHOKODWENI BRIDGE, PICK AND DROP OFF PASSENGERS, LEFT NDABEZITHA ROAD AND RANK AT FOLWENI TAXI RANK.

			transport Department: Transport Province of KwaZulu-Natal		GAZETTE LGKZNG23-2017-SEP REGION: ALL	I
1)	۸n		lumber: APP0092098	2)	Gazette Number: LGKZNG23-2017-SEP]
3)	Ap ID	• plicant: N\ NO. 80122	N HLELA	4)	Applicant Address: 105 GOQO STREET UMLAZI T/SHIP DURBAN KWA-ZULU NATAL 4000	
5)			nce Holder: NOT APPLICABLE APPLICABLE	6)	Existing Licence Holder Address: NOT APPLICABLE	
7)	Ту	pe of appli	cation: NEW OPERATING LICENCE	8)	Operating Licence Number: NOTAVAILABL	E
9)		•••	: MINIBUS	10)	1 X 15 (SEATED) + 0 (STANDING)	
<u> </u>		gion: NINC				
12.1		TOWARDS OF PASSE NKONKA	S MALUKAZI TOWNSHIP. AFTER PÁSSING I ENGERS GOING TO FOLWENI, PASSING EN	MBHO 1ATSH GARAC	MAIN ROAD, TURN RIGHT TO M35, PROCEE DKODWENI BRIDGE, DROPPING AND PICKIN HENI AMHLOPHE, NSIMBINI, POLICE STATIC GE, FOLWENI POLICE STATION, TURN LEFT URN BACK ON THE SAME ROUTE.	IG DN,
12.2		2. FOLWE	NI TO JACOBS.			
		RIGHT M3 CENTRE, AIRPORT, ROAD, TU BLUFF RC ROAD, IN RIGHT IN PROSPEC	TÚRN RIGHT TO PROSPECTON ROAD, TUF LEFT INTO INKOSI ALBERT LUTHULI HIGH IRN LEFT LANSDOWNE ROAD, RIGHT LERV DAD, TURN RIGHT BLAFOUR ROAD, PROCE TO JACOBS ROAD, TURN AROUND AT THE TO QUALITY STREET, LEFT M4 / INKOSI ALE CTON ROAD, LEFT OLD MAIN ROAD, RIGHT	EFFEI RN LE WAY, VICK I ED S M4 IN BERT	ELS ROAD, INTO WILCOX ROAD, PASS TRAD EFT INTO N2, PASS DURBAN INTERNATIONA , TURN OFF MEREWENT, RIGHT DURANTA ROAD, LEFT CHAMBERLAIN ROAD, LEFT STRAIGHT THEN TURN LEFT INTO TEAKWOO NTERCHANGE, BACK ALONG BALFOUR ROA	NL DD ND,
12.3		3. FOLWE	NI TO PROSPECTON.			
		PROCEED	ALONG M35, LEFT INTO OLD MAIN ROAD,	TURI IUE E) ALONG NDABEZITHA ROAD, TURN RIGHT N N RIGHT JEFFELS ROAD, INTO JOYNER ROA EAST, TURN RIGHT PROSPECTON ROAD, LE IVED RANK AT ISIPINGO.	AD,
12.4		FROM FO ROAD, TU MBHOKOI AMANZIM ALONG R	IRN RIGHT JEFFELS ROAD, INTO JOYNER F DWENI BRIDGE, PASS ATHLONE PARK, KIN	ROAD IGSW AROL	VAY HOSPITAL, PROCEED ALONG R102, PAS UND AT THE WINKELSPRUIT TESTING CENT	
12.5		FROM ISII PASSING NKONKA SCHOOL,	MALUKAZI TOWNSHIP, PROCEED ALONG I RESERVE, NSIMBINI POLICE STATION, TUF	M35, F RN LE	RIGHT OLD MAIN ROAD, TURN RIGHT M35, PASSING AMATSHE AMHLOPHE RESERVE, EFT GOLOKODO HIGHWAY, PASS GOLOKOD AROUND AT ANGLICAN CHURCH, RETURN ⁻	



Department: Transport Province of KwaZulu-Natal

GAZETTE LGKZNG23-2017-SEP

REGION: ALL

12.6 FOLWENI TO DURBAN

STARTING POINT ON D994, PASSING DEPARTMENT OF AGRICULTURE, NJAPHA STORE, ZAMAKAHLE STORE, CHARLES SABLEO HIGH SCHOOL, NATHANIEN HP SCHOOL, TURN RIGHT R603, LEFT M35, LEFT OLD MAIN ROAD, INTO JEFFELS ROAD, INTO WILCOX ROAD, PASS TRADE CENTRE, RIGHT R102/PROSPECTO ROAD, LEFT N2, LEFT INTO M4, LEFT MOORE ROAD, RIGHT WARWICK AVENUE, INTO UNIVERSITY AVENUE AND PROCEED TO THE UNIVERSITY CAR PARK RANK.

RETURN TRIP.

FROM UNIVERSITY AVENUE, TURN RIGHT LANCERS ROAD, LEFT WILLS ROAD, LEFT SYRINGA ROAD, LEFT BEREA ROAD, INTO WEST STREET, RIGHT PARK STREET, INTO M4 / INKOSI ALBERT LUTHULI HIGHWAY, LEFT N2, PASS DURBAN INTERNATIONAL AIRPORT, TURN RIGHT PROSPECTON ROAD, LEFT WILCOX ROAD, INTO JEFFELS ROAD, RIGHT M35, PASSING MALUKAZI TOWNSHIP, AFTER MBHOKODWENI BRIDGE, PICK AND DROP OFF PASSENGERS, LEFT NDABEZITHA ROAD AND RANK AT FOLWENI TAXI RANK.

			transport Department: Transport Province of KwaZulu-Natal			GAZETTE LGKZNG23-2017-SEP REGION: ALL
4	A	nliastian N		2)	Conotto Number 0	
	Ap ID	plicant: TN NO . 54071		2) 4)	Gazette Number: LGI Applicant Address: G 526 NTUZUMA KWAMASHU KWAZULU NATAL	KZNG23-2017-5EP
			nce Holder: NOT APPLICABLE PPLICABLE	6)	4360 Existing Licence Hol NOT APPLICABLE	der Address:
7)	Ту	pe of appli	cation: NEW OPERATING LICENCE	8)	Operating Licence N	umber: NOTAVAILABLE
9)	Vel	hicle Type	: MINIBUS	10)	1 X 15 (SEATED) + 0	(STANDING)
		gion: GRE	ATER NORTH			
12.1			PROVED TAXI RANK IN NTUZUMA TO POIN JP OR SETTING DOWN OF PASSENGERS E			OF KZN ONLY. NO
12.2		(S) 1 TO 4 COAST RO OR RIGHT AND PRO FROM ITH INNER CIF (M25) RIG NORTH C FROM TH INTO INAN PROCEED FROM TH N2 LEFT I PROCEED FROM TH ROAD INT RIGHT IN SOLDIER' WAY TAXI AND PRO	ENDELE DRIVE TAXI RANK NEAR KWANOZ ABOVE INTO NTUZUMA ACESS ROAD RIG DAD INTO UMGENI ROAD (PROCEED TO SG INTO LEOPOLD STREET STREET RIGHT II CEED TO CENTENARY ROAD TAXI RANK. ENDELE DRIVE TAXI RANK NEAR KWANOZ RCLE ROUTES WITHIN NTUZUMA AS PER F HT INTO THE N2 LEFT INTO INANDA ROAD OAST ROAD AND PROCEED TO THE END F E STATING POINT IN 1.1 ABOVE INTO KWA NDA ROAD (M21) OFF RAMP LEFT INTO UM D TO THE END POINTS AS IN 1.1 E STARTING POINT IN 1.1 ABOVE INTO KWA NTO THE N3 ALONG THE N3 INTO OLD DUT D TO CENTENARY ROAD TAXI RANK OR INTO D TO SOLDIER'S WAY TAXI RANK. E STARTING POINT IN 1.1 ABOVE INTO KWA TO NAGENI ROAD LEFT INTO ARGYLE ROA TO BAY TERRACE RIGHT INTO ARGYLE ROA S WAY RIGHT INTO QUEEN STREET RIGHT RANK OR INTO LEOPOLD STREET RIGHT CEED TO CENTENARY ROAD TAXI RANK.	HT IN OLDIE NTO V ZAZA ROUTI O (M21 POINT MASH GENI CAMAS IGENI CAMAS IGENI CAMAS IGENI CAMAS IGENI	TO KWAMASHU HIGH R'S WAY AND TO SOL VARWICK AVENUE IN SHOPPING CENTRE A ES 1 TO 4 ABOVE INTO I) INTO SEA COW LAK S AS IN 1.1 ABOVE. IU HIGHWAY (M25 RIG ROAD (M19) ALONG U SHU HIGHWAY RIGHT ICE STREET RIGHT IN ICE STREET RIGHT IN SHU HIGHWAY (M25) II SHU HIGHWAY (M25) II	WAY (M25) INTO NORTH LDIER'S WAY TAXI RANK TO CENTENARY ROAD ALONG ANY OF THE D KWAMASHU HIGHWAY E ROAD RIGHT INTO GHT INTO THE N2 LEFT JMGENI ROAD AND INTO THE N2 ALONG THE ITENARY ROAD AND ITO SOLDIER'S WAY AND NTO NORTH COAST ROAD INTO POINT ROAD NCE ROAD LEFT INTO PROCEED TO SOLDIER'S
12.3		FROM TH ALONG AI LEFT INTO INTO R102 IRELAND ALTERNA ALONG TH INTO PHO	E STARTING POINT (ITHENDELE DRIVE TA) NY OF THE INNER CIRCLE ROUTES WITHIN O NTUZUMA ACCESS ROAD RIGHT INTO K 2 PASS WHITE HOUSE SHOPPING CENTRE STREET AND PROCEED TO AN APPROVED TIVE ROUTE HE SAME ROUTE ABOVE INTO NTUZUMA A ENIX HIGHWAY LEFT INTO R102 AND PRO	N NTU WAMA ALOI TAXI	ZUMA TOWNSHIP ALC SHU HIGHWAY (M25) NG R102 RIGHT INTO I RANK ON IRELAND S SS ROAD INTO INDUS TO VERULAM AS PEI	DNG ITHENDELE DRIVE ALONG THE M25 LEFT WICK STREET LEFT INTO STREET. TRIAL PARK ROAD LEFT
			TOR. NOTIONING OF OF FAGUENOEND OF			

		transport Department: Transport Province of KwaZu	lu-Natal				GAZET LGKZNG23-2 REGION: ALL	017-SEP
12.4	ANY OF T LEFT INT N2 ALON JOHNS A	E STARTING POINT HE INNER CIRCLE F O NTUZUMA ACCED G THE N2 LEFT INTO /ENUE RIGHT INTO CEED TO THE END	ROUTES 1 TO 4 D ROAD RIGHT) INANDA ROAL OLD MAIN ROA	WITHIN NTU F INTO KWAM D (M21) OFF F AD LEFT INTC	ZUMA TOWN IASHU HIGHW RAMP RIGHT	SHIP ALON VAY (M25) INTO UMG	NG ITHENDEL TURN RIGHT ENI ROAD (N	E DRIVE INTO THE I19) INTO ST
	FROM TH ALONG T	E STARTING POINT HE N2 INTO THE N3 TO HILL STREET AN	INTO THE M13	RIGHT INTO	OLD MAIN RO	DAD RIGH		
	ROAD (M REGENT ROAD RIC INTO KYA INTO ALE	E STARTING POINT 19) ALONG THE M19 STREET RIGHT INTO GHT INTO OLD MAIN LAMI ROAD INTO CI XANDER ROAD LEF AND PROCEED TO T	RIGHT INTO C CHELSEA AV ROAD RIGHT I RCUIT ROAD L T INTO OLD MA	TTO VOLEK I ENUE LEFT II INTO TRAFFO EFT INTO MA AIN ROAD RIO	ROAD LEFT IN NTO CHELSE, ORD ROAD LE ALCOLM ROAI GHT INTO MO	NTO SHEP A AVENUE FT INTO H D LEFT INT	STONE ROAD LEFT INTO E IILLCLIMB RC TO ALBERT R	D LEFT INTO SCOM DAD LEFT OAD LEFT
12.5	ROAD INT ROAD AL	LDIER'S WAY TAXI I TO NORTH COAST R ONG NTUZUMA ACC NY OF THE INNER C	OAD INTO KW/	AMASHU HIG GHT INTO ITH	HWAY (M25) I ENDELE DRIV	_EFT INTO	NTUZUMA A	CCESS
	ALBERT S	NTENARY ROAD TA STREET INTO UMGE CEED TO THE END	NI ROAD INTO	NORTH COA	ST ROAD INT	-		
	CANONG.	LDIER'S WAY TAXI I ATE ROAD OR FROM STREET INTO CAN AMASHU HIGHWAY	A CENTENARY ONGATE ROAD	ROAD TAXI F	RANK RIGHT I /ESTERN FRE	NTO MARI EEWAY (N	KET ROAD RI 3) INTO THE N	GHT INTO N2 LEFT
12.6	FROM TH ALONG A DRIVE LE HIGHWAY INTO TAN RAMP TO PROCEEL	A TO PHOENIX (UMH E STARTING POINT NY OF THE INNER C FT INTO NTUZUMA ' RIGHT INTO INTO I AGER WAY RIGHT I THE M4 RIGHT INT(D TO THE RANK (S) LEFT INTO THE N2 F	(ITHENDELE D IRCLE ROUTE: ACCESS ROAD M41 LEFT INTO NTO LAGOON O ARGYLE ROA AS PER ANY O	S 1 TO 4 WITH INTO INDUS UMHLANGA DRIVE RIGHT AD LEFT INTC F THE ROUTE	HIN ŃTUZUMA TRIAL PARK F ROCKS DRIV INTO LIGHT UMGENI RO ES (1.1 TO 1.5	A TOWNSH ROAD LEF E INTO LIC HOUSE RC AD LEFT II) ALTERNA	IIP ALONG IT T INTO PHOE GHTHOUSE R DAD LEFT IN NTO UMGENI ATIVE ROUTE	HENDELE INIX OAD LEFT TO AN ON ROAD AND ALONG
12.7	FROM KV ROAD, IN TO THE R	SHU TO NTUZUMA /AMASHU MAIN TAX TO ITHENDELE DRIV ANK ON ITHENDELE ERNATIVE ROUTE	/E AND PROCE	ED TO THE I	NNER CIRCLE			
	FROM KW ROAD, IN UMBHALA INNER CI NEAR BH	/AMASHU MAIN TAX TO UNDIYAZANA GF ANE, RIGHT INTO IH RCLE ROUTES WITH EKUZULU DROVE.	ROVE, INTO INC OBHE AVENUE IIN NTUZUMA	GCEBO DRIVE	E, RÍGHT INTO THENDELE D	D IBHUCU RIVE AND	DRÍVE, RIGH PROCEED T	T INTO O THE
	FROM BE PROCEEI ITHENDE	ER'S TAXI RANK TO STER'S TAXI RANK,) TO ANY OF THE IN _E DRIVE AND BHEM /ASHU CROSSROAI	LEFT INTO NT INER CIRCLE R (UZULU DRIVE	ROUTE(S) 1 TO TAXI RANK.				
	FROM KW HIGHWAY TO ANY C	/AMASHU CROSSRO (M25), LEFT INTO N OF THE INNER CIRCI ILU DRIVE TAXI RAN	DADS TAXI RAN ITUZUMA ACCI LE ROUTE(S) 1	NK, LEFT INT(ESS ROAD, R	IGHT INTO IT	HENDELE	DRIVE AND F	PROCEED

	transport Department: Transport Province of KwaZulu	-Natal	GAZETTE LGKZNG23-2017-SEP REGION: ALL	
1)	Application Number: APP0092106	2)	Gazette Number: LGKZNG23-2017-SEP	
3)	Applicant: SM MHLUNGU ID NO. 7808015847089 Association: BESTER TAXI ASSOC	4) CIATION	Applicant Address: 141 BOWOOD CRESENT CATO MANOR KWAZULU NATAL 4091	
5)	Existing Licence Holder: NOT APP ID NO. NOT APPLICABLE	LICABLE 6)	Existing Licence Holder Address: NOT APPLICABLE	
7)	Type of application: NEW OPERAT	ING LICENCE 8)	Operating Licence Number: NOTAVAILABLE	
9)	Vehicle Type: MINIBUS TAXI	10)	1 X 9-16 (SEATED) + 0 (STANDING)	
11)	Region: GREATER NORTH			
12.1	CONNAUGHT BRIDGE, UMGEN	I ROAD, SOLDIER'S WAY T D WARWICK AVENUE AND	AND M25, M25, R102 (NORTH COAST ROAD), TAXI RANK, ALTERNATIVELY, RIGHT INTO) PROCEED TURNING LEFT INTO ETNA LANE TO	0
	INTO ALBERT STREET, INTO U (M25), RIGHT INTO NTUZUMA A	MGÉNI ROAD, INTO NORT CCESS ROAD AND PROC	K AVENUE, RIGHT INTO ALICE STREET, LEFT TH COAST ROAD, INTO KWAMASHU HIGHWAY EED TO BESTERS TAXI RANK, RANK 403.	
	INTO MARKET ROAD, RIGHT IN	TO LEOPOLD STREET, IN RTH, KWAMASHU HIGHWA	K AVENUE, RIGHT INTO ALICE STREET, RIGHT TO CANONGATE ROAD, INTO THE N3, AY (M25), RIGHT INTO NTUZUMA ACCESS ROAI	
	LEFT INTO ALBERT STREET, IN	ITO UMGENI ROAD, SOLDI	RWICK AVENUE, RIGHT INTO ALICE STREET, NERS WAY, INTO FIELD STREET, LEFT INTO ND PROCEED AS PER SECOND ALTERNATIVE.	-
12.2	FROM BESTERS TAXI RANK, (R (KWAMASHU HIGHWAY), ALON INTO INANDA ROAD, INTO SEA ROAD, INTO SOLDIER'S WAY A RESTRICTION: NO PICKING UP PASSENGERS ALTERNATIVELY	ANK NO.403), CORNER OF G THE M25, RIGHT INTO T COW LAKE ROAD, RIGHT ND PROCEED TO RANK N ON UMGENI ROAD (M19) OPOLD STREET, RIGHT IN	F NTUZUMA ACCESS ROAD AND M25 THE OFF-RAMP TO INANDA ROAD (M21), LEFT INTO NORTH COAST ROAD, INTO UMGENI IO.370 ON SOLDIER'S WAY. AND INANDA ROAD (M21). NTO WARWICK AVENUE AND PROCEED	
12.3		· · ·		
	(KWAMASHU HIGHWAY), TO TH (M19), ALONG THE M19, LEFT II RIGHT INTO BAY TERRACE, RIG SOLDIER'S WAY, RIGHT INTO G SOLDIER'S WAY TAXI RANK.	IE N2, LEFT ÎNTO INANDA NTO ARGYLE ROAD, RIGH GHT INTO STANGER STRE	F NTUZUMA ACCESS ROAD AND M25 ROAD OFF-RAMP, LEFT INTO UMGENI ROAD IT INTO BRICKHILL ROAD, INTO POINT ROAD, EET, LEFT INTO ORDNANCE ROAD, LEFT INTO ITO FIELD STREET AND PROCEED TO	
	ALTERNATIVELY.			
			D WARWICK AVENUE, LEFT INTO ETNA LANE 1 AND RETURN AS PER FIRST, SECOND AND	
	RESTRICTION: {NO PICKING U	P PASSENGERS ON UMGE	ENI ROAD (M19) AND INANDA ROAD (M21).	

	transport Department: Transport Province of KwaZulu-Natal	GAZETTE LGKZNG23-2017-SEP REGION: ALL
12.4	BESTER TO RANK 421 VIA PHOENIX INDUSTRIAL PARK	
	FROM BESTERS TAXI RANK (RANK NO.403), CORNER OF NT (KWAMASHU HIGHWAY), INTO INDUSTRIAL PARK ROAD, RIG DRIVE TO JUNCTION WITH M25, M25 BECOMING R102 AND I OUT IN ROUTE 1 ABOVE AND RETURN AS PER ALTERNATIV	CHT INTO ABERDARE DRIVE INTO HUNSLET
12.5	INNERCIRCLE -AREA 3	
	FROM BESTERS TAXI RANK, CORNER OF NTUZUMA ACCES ROAD, LEFT INTO BUNGEZI ROAD, RIGHT INTO NTETHE RO THANGO ROAD, INTO VILAKAZI ROAD, LEFT INTO MZOMUSI ROAD AND PROCEED TO BESTERS TAXI RANK.	AD, RIGHT INTO LWEMBU ROAD, INTO
	INNER CIRCLE - AREA 4 – OVERSPILL AREA	
	FROM BESTERS TAXI RANK, CORNER OF NTUZUMA ACCES ACCESS ROAD, LEFT AT THE TRAFFIC CIRCLE INTO VEZI RU RETURN ALONG VEZI ROAD, TURN RIGHT INTO NTUZUMA A TAXI RANK.	DAD AND PROCEED TO OVERSPILL AREA,
	INNERCIRCLE - AREA 1 - MADLALA ROAD	
	BESTERS RANK CORNER OF NTUZUMA ACCESS ROAD AND INTO MADLALA STREET, RIGHT INTO (MTHOMBE ROAD AND RETURN) INTO MADLALA STREET, LEFT INTO NTUZUMA AC TAXI RANK.	RETURN INTO ZABALAZA STREET AND
12.6	FROM BESTER TAXI RANK LEFT TO NTUZUMA ACCESS RO. BRIDGE CITY INTERMODAL FACILITY.	AD LEFT TO RAILWAY ROAD PROCEED TO

		transport Department: Transport Province of KwaZulu-Natal		GAZETTE LGKZNG23-2017-SEP REGION: ALL
1)	Application I	Number: APP0092109	2)	Gazette Number: LGKZNG23-2017-SEP
3)	ID NO. 73092	B HLONGWANE 265599082 CATOR-MANOR TAXI ASSOCIATION	4)	Applicant Address: UNIT 58 BLOCK A DALTON ROAD CONGELA KWA-ZULU NATAL 4001
5)	Existing Lice ID NO. NOT	ence Holder: NOT APPLICABLE APPLICABLE	6)	Existing Licence Holder Address: NOT APPLICABLE
7)	Type of appl	ication: NEW OPERATING LICENCE	8)	Operating Licence Number: NOTAVAILABLE
9)	Vehicle Type	: MINIBUS TAXI	10)	1 X 9-16 (SEATED) + 0 (STANDING)
11)	Region: DUF	RBAN CENTRAL		
12.1	TAXI STO FROM RA BELLAIR ROAD, LE INTO AN ROAD SC STREET F	P) NK NO.70 ON DURBAR ROAD, ALONG DU ROAD, RIGHT INTO JAN SMUTS HIGHWAY FT INTO AN ONRAMP TO THE WESTERN OFF-RAMP T BEREA ROAD NORTH, RIGH	NBAR (, LEFT FREEV T INTO REET L	CATO MANOR TO DURBAN (VICTORIA STREET ROAD, RIGHT INTO WIGGINS ROAD, LEFT INTO INTO BRICKFIELD ROAD, LEFT INTO RANDLES VAY (N3), EASTBOUND, ALONG THE N3, LEFT BOTANIC GARDENS ROAD, LEFT INTO BEREA EFT INTO FIELD STREET LEFT INTO QUEENS POINT ON VICTORIA STREET OPPOSITE
	FROM RA FRANCOI GALE STI LEFT INT WEST ST TO THE E	REET, RIGHT INTO MOORE ROAD, LEFT IN O CANONGATE ROAD AND PROCEED TO	T INTO NTO W/ CANOI INTO C ITE SO	BERÉA ROAD INTO WEST STREET OR INTO ARWICK AVENUE {ALONG WARWICK AVENUE, NGATE SOUTH TAXI RANK} OR {RIGHT INTO DUEEN STREET, RIGHT INTO VICTORIA STREET LDIERS WAY BUS RANK.

		transport Department: Transport Province of KwaZulu-Natal	GAZETTE LGKZNG23-2017-SEP REGION: ALL
12.2	ENSIMBII	NI (PUTNEY PLACE) TO DURBAN (VICTORIA STREET TAXI STOP).	
	PLACE/ST DUNBAR HIGHWAY WESTERI NORTH, F INTO WES	E STARTING POINT AT THE INTERSECTION OF NUBIAN AVENUE AND TAFFORD CRESCENT, ALONG NUBIAN AVENUE, LEFT INTO BOROUGI ROAD, RIGHT INTO WIGGINS ROAD, LEFT INTO BELLAIR ROAD, RIGH Y LEFT INTO BRICKFIELD ROAD, LEFT INTO RANDLES ROAD, LEFT INTO N FREEWAY (N3)EASTBOUND, ALONG THE N3, LEFT INTO AN OFF-RA RIGHT INTO BOTANIC GARDENS ROAD, LEFT INTO BEREA ROAD SOU ST STREET, LEFT INTO FIELD STREET, LEFT INTO QUEENS STREET, TO THE END POINT OF VICTORIA STREET OPPOSITE SOLDIER'S WAY	H ROAD, LEFT INTO T INTO JAN SMUTS TO AN ON-RAMP TO THE MP TO BEREA ROAD ITH, INTO BEREA ROAD RIGHT INTO VICTORIA
	ALTERNA	ATIVE	
	PLACE/ST DUNBAR INTO BER WARWICH CANONG QUEEN S SOLDIER' (CANONG AVENUE / ROAD, LE WESTERN NORTH, II	THE STARTING POINT AT THE INTERSECTION OF NUBIAN AVENUE AND TAFFORD CRESCENT, ALONG NUBIAN AVENUE, RIGHT INTO BOROUG ROAD, LEFT INTO BOOTH ROAD, INTO FRANCOIS ROAD, LEFT INTO I ROAD INTO WEST STREET OR INTO GALE STREET, RIGHT INTO I (AVENUE {ALONG WARWICK AVENUE, LEFT INTO CANONGATE ROA ATE SOUTH TAXI RANK} OR RIGHT INTO WEST STREET} LEFT INTO F TREET, RIGHT INTO VICTORIA STREET TO THE END POINT ON VICTO S WAY BUS RANK. INWARD JOURNEY - FROM ENSIMBINI (PUTNEY F FATE SOUTH TAXI RANK)FROM THE STARTING POINT AT THE INTERS AND PUTNEY PLACE/STAFFORD CRESCENT, ALONG NUBIAN AVENU FT INTO DUNBAR ROAD, RIGHT INTO WIGGINS ROAD, LEFT INTO AN N FREEWAY(N3), EASTBOUND, ALONG THE N3, LEFT INTO AN OFF-RA NTO OLD DUTCH ROAD, RIGHT INTO MARKET ROAD, RIGHT INTO LEG ATE ROAD AND PROCEED TO THE END POINT AT CANONGATE ROAD	GH ROAD, RIGHT INTO JMBILO ROAD (RIGHT MOORE ROAD, LEFT INTO D AND PROCEED TO IELD STREET, LEFT INTO ORIA STREET OPPOSITE PLACE) TO DURBAN SECTION OF NUBIAN IE, LEFT INTO BOROUGH ON-RAMP TO THE AMP TO BEREA ROAD OPOLD STREET, INTO
	RESTRIC	TED FROM PICKING UP ALONG BEREA ROAD SOUTH AND WEST STR	EET.
	RETURN		
	ROAD, IN ROAD, LE RIGHT IN NUBIAN A PUTNEY F	NONGATE SOUTH TAXI RANK (DURBAN) TO: ENSIMBINI (PUTNEY PL. TO THE WESTERN FREEWAY, (N3), WESTBOUND LEFT INTO AN OFF- FT INTO BRICKFIELD ROAD, RIGHT INTO JAN SMUTS HIGHWAY, LEF TO WIGGINS ROAD, LEFT INTO DUNBAR ROAD, RIGHT INTO BOROUG VENUE AND PROCEED TO THE END POINT AT THE INTERSECTION O PLACE AND STAFFORD CRESCENT. JOURNEY - FROM VICTORIA STREET TAXI STOP TO STARTING POINT	RAMP TO BRICKFIELD T INTO BELLAIR ROAD, GH ROAD, RIGHT INTO OF NUBIAN AVENUE AND

		transport		GAZETTE
		Department: Transport		LGKZNG23-2017-SEP REGION: ALL
12.3	VIEW RC UMKUBA ROAD, A BELLAIR ROAD, LI INTO AN	DAD, LEFT INTO SUNDERLAN AN DRIVE, RIGHT INTO RIDO ND PROCEED ALONG BELLA ROAD, RIGHT INTO JAN SM EFT INTO AN ON-RAMP TO T OFF-RAMP TO BEREA ROAI	ALONG DUNBAR ROAD, CROSS OV ID ROAD, LEFT INTO UMKUBAAN D GE VIEW ROAD, RIGHT INTO BOOT AIR ROAD TO THE RANK ON BELLA UTS HIGHWAY, LEFT INTO BRICKF THE WESTERN FREEWAY (N3), EAS O NORTH INTO OLD DUTCH ROAD, O CANONGATE SOUTH TAXI RANK.	/ER BOOTH ROAD, INTO RIDGE DRIVE, RETURN ALONG 'H ROAD, LEFT INTO BELLAIR IR ROAD, AND PROCEED ALONG 'IELD ROAD, LEFT INTO RANDLES STBOUND, ALONG THE N3, LEFT RIGHT INTO MARKET STREET,
	WEST ST	NTO BOTANIC GARDENS RO. TREET, LEFT INTO FIELD STI END POINT ON VICTORIA ST	AD, LEFT INTO BEREA ROAD SOUT REET, LEFT INTO QUEEN STREET, REET OPPOSITE SOLDIERS WAY I	RIGHT INTO VICTORIA STREET
	MANORS FROM PI STREET, WESTBC JAN SML	CTORIA STREET TAXI STOP S. CK UP POINT ON VICTORIA , LEFT INTO LEOPOLD STRE DUND, LEFT INTO AN OFF-RA JTS HIGHWAY, LEFT INTO BE	TO STARTING POINT: RANK NO: 7 STREET, RIGHT INTO QUEEN STRI ET, INTO CANONGATE ROAD INTO MP TO BRICKFIELD ROAD, LEFT II ELLAIR ROAD, RIGHT INTO WIGGIN PROCEED TO RANK NO: 70 DUNBA	EET, RIGHT INTO RUSSEL THE WESTERN FREEWAY (N3), NTO BRICKFIELD, RIGHT INTO IS ROAD, LEFT INTO DUNBAR
	AVENUE		ORE ROAD, LEFT INTO WARWICK DAD AND PROCEED TO CANONGA	
	WESTBC JAN SML RIDGE V UMKUBA	DUND, LEFT INTO CANONGA JTS HIGHWAY, LEFT INTO BI IEW ROAD, LEFT INTO SUNI	NK, INTO CANONGATE ROAD, INTO TE ROAD, INTO AN OFF-RAMP TO I ELLAIR ROAD PROCEED LEFT INTO DERLAND ROAD, LEFT INTO UMKU GE VIEW ROAD, ACROSS BOOTH F BAR ROAD.	BRICKFIELD ROAD, RIGHT INTO D BOOTH ROAD, LEFT INTO BAAN DRIVE, RETURN ALONG
12.4	000000	00		
12.5	FROM RA BELLAIR ROAD, LI LEFT INT ROAD, R PROCEE CANONG CATO M OFF-RAM LEFT INT ROAD AN TAXI STO VICTORI, STREET, OFF-RAM	ANK NO.70 ON DUNBAR ROA ROAD, RIGHT INTO JAN SM EFT INTO AN ON-RAMP TO T O AN OFF-RAMP TO BEREA IGHT INTO MARKET ROAD, I D TO THE END POINT AT CA SATE ROAD SOUTH TAXI RAI ANOR. INTO CANONGATE ROAD, LE TO BELLAIR ROAD, RIGHT IN ND PROCEED TO RANK NO.7 DP TO STARTING POINT: RA A STREET, RIGHT INTO QUE , INTO CANONGATE ROAD, LE MP TO BRICKFIELD ROAD, LE	CATO MANOR TO DURBAN (CANC AD, ALONG DUNBAR ROAD, RIGHT UTS HIGHWAY, LEFT INTO BRICKF HE WESTERN FREEWAY, (N3), EA ROAD NORTH, ALONG BEREA RO RIGHT INTO LEOPOLD STREET, IN NONGATE SOUTH TAXI RANK. RE NK (DURBAN) TO STARTING POINT DAD, INTO WESTERN FREEWAY (N EFT INTO BRICKFIELD ROAD, RIGH TO WIGGINS ROAD, LEFT INTO DU 70 ON DUNBAR ROAD. RETURN JOU NK NO:70 (DUNBAR ROAD) CATO N EN STREET, RIGHT INTO RUSSEL NTO THE WESTERN FREEWAY (N3 EFT INTO BRICKFIELD ROAD, RIGH TO WIGGINS ROAD, LEFT INTO DU	INTO WIGGINS ROAD, LEFT INTO FIELD ROAD, LEFT INTO RANDLES STBOUND, (N3), ALONG THE N3, AD NORTH, INTO OLD DUTCH TO CANONGATE ROAD AND TURN JOURNEY - FROM F: RANK NO:70 (DURBAR ROAD) I3), WESTBOUND, LEFT INTO AN IT INTO JAN SMUTS HIGHWAY, JNBAR ROAD, ALONG DUNBAR JRNEY - FROM VICTORIA STREET MANOR.FROM PICK UP POINT ON STREET, LEFT INTO LEOPOLD B) WESTBOUND, LEFT INTO AN IT INTO JAN SMUTS HIGHWAY,
		ND PROCEED TO RANK NO:7		

		transport Department: Transport Province of KwaZulu-Natal		GAZETTE LGKZNG23-2017-SEP REGION: ALL
1)	Application I	Number: APP0092115	2)	Gazette Number: LGKZNG23-2017-SEP
3)	Applicant: P ID NO. 68040 Association:	15643082	4)	Applicant Address: 58 RUTHERFORD CIRCLE BISLEY PIETERMARITZBURG 3201
5)	Existing Lice ID NO. NOT A	ence Holder: NOT APPLICABLE APPLICABLE	6)	Existing Licence Holder Address: NOT APPLICABLE
7)	Type of appl	ication: NEW OPERATING LICENCE	8)	Operating Licence Number: NOTAVAILABLE
9)	Vehicle Type	: MINIBUS TAXI	10)	1 X 9-16 (SEATED) + 0 (STANDING)
11)	Region: UMC	GUNGUNDLOVU		
12.1	MR7, EDE STREET OUTBOU BUS/TAXI	ENDALE, LONGMARKET, RETIEF, PIETERM/ FAXI TERMINAL (KPC0023).	ARITZ IAL (K	PC0023) VIA PIETERMARITZ, WEST STREET
	INBOUNE ROUTE 13 TO SLAT OUTBOU BUS/BUS UNIT CC- PAULPIET FROM AP FROM AP FROM LU TURN LEI MANGOS FROM AP FROM AP TURN INT DROP AN PAULPIET FROM AP	3 (KWAPATA), MR7,EDENDALE,PIETERMAR TER STREET TAXI TERMINAL (KPC0023). IND FROM: SLATTER STREET TAXI TERMIN TAXI STATION, WEST, LOOP, EDENDALE, I THWALA VINICITY -IMBALENHLE CLINIC (K TERSBURG,2207J92207J900052975,KZNBRO PROVED TAXI RANK AT LONGRIDGE TO AL GE TURN LEFT TO JOIN R33, STRAIGHT TO TURN RIGHT INTO KRUGER STREET, STRA GERS, INA - PAULPIETERSBURG,2207J92207J9000 PROVED TAXI RANK AT LUJOJWANA TO AL JOJWANA, PIENSRAND ROAD P271, TURN FT INTO JOUBERT STREET, TURN RIGHT IN UTHU - PAULPIETERSBURG,2207J92207J900 PROVED TAXI RANK AT MANGOSUTHU TO INGOSUTHU INTO PIENSRANS ROAD P271 TURN INTO JOUBERT STREET, TURN RIGHT IN UTHU - PAULPIETERSBURG,2207J92207J9000 PROVED TAXI RANK AT MANGOSUTHU TO INGOSUTHU INTO PIENSRANS ROAD P271 TURN INTO JOUBERT STREET, TURN RIGHT INTO JOUBERT STREET, TURN RIGHT INTO JOUBERT STREET, TURN RIGH NE - PAULPIETERSBURG,2207J92207J9000 PROVED TAXI RANK AT OPHUZANE TO AP NE, JOIN PIENSRAND ROAD P271, TURN LE TO JOUBERT STREET, TURN RIGHT INTO K D PICK PASSENGERS, TERSBURG - THOLAKELE, 2207J92207J9000	AITZBU NAL (K MR7, F (PE019 CEMP) DPRO DPAU AIGHT 052970 PPRO D52970 NTO T 000529 APPF , TURI 1T INT 52978, PRO ERK S 052979 AULPII REET, DROF	00000322, VED TAXI RANK IN PAULPIETTERSBURG FROM LPIETTERSBURG, TURN LEFT TO HIGH INTO THE RANK, DROP AND PICK 6,KZNBRCEPM00000396, VED TAXI RANK IN PAULPIETTERSBURG TO JOIN R33, STRAIGHT INTO MARK STREET, HE TAXI RANK, DROP AND PICK PASSENGERS, 977,KZNBRCEMP00000326, ROVED TAXI RANK IN PAULPIETTERSBURG N LEFT TO R33, STRAIGHT INTO MARK O TAXI RANK, DROP AND PICK PASSENGERS, KZNBRCEMP00000326, CO TAXI RANK, DROP AND PICK PASSENGERS, STREET, TO R33, STRAIGHT INTO MARK O TAXI RANK, DROP AND PICK PASSENGERS, KZNBRCEMP00000400 /E DTAXI RANK IN PAULPIETTERSBURG FROM D JOIN R33, STRAIGHT INTO MARK STREET, STREET, TURN RIGHT INTO THE TAXI RANK, 9, KZNBRCEMP00000401, ETERSBURG JOIN PIENSRAND ROAD P271, TURN LEFT INTO HIGH STREET, TURN LEFT
	APPROVE UUBIVAN STREET,	ED TAXI RANK AT UBIVANYANA T APPROVI YANA TURN LEFT TO JOIN R33, STRAIGHT TURN RIGHT INTO KRUGER STREET, STRA GERS,KLEMPSLUS.	ED TA TO P/	XI RANK IN PAULPIETTERSBURG FROM AULPIETTERSBURG, TURN LEFT TO HIGH

	I I I I I I I I I I I I I I I I I I I	transport Department: Transport Province of KwaZulu-Natal		GAZETTE LGKZNG23-2017-SEP REGION: ALL
1)	Application Nu	umber: APP0092116	2)	Gazette Number: LGKZNG23-2017-SEP
3)	Applicant: LV ID NO. 550524 Association: N		4)	Applicant Address: 147 AVOCA HILLS DRIVE DURBAN KWA ZULU NATAL 4360
5)	Existing Licen ID NO. NOT AF	ce Holder: NOT APPLICABLE PPLICABLE	6)	Existing Licence Holder Address: NOT APPLICABLE
7)	Type of applic	ation: NEW OPERATING LICENCE	8)	Operating Licence Number: NOTAVAILABLE
9)	Vehicle Type:	MINIBUS TAXI	10)	1 X 9-16 (SEATED) + 0 (STANDING)
11)	Region: GREA	TER NORTH		
12.1	(S) 1 TO 4 A COAST RO OR RIGHT	ABOVE INTO NTUZUMA ACESS ROAD RIG AD INTO UMGENI ROAD (PROCEED TO S	HT IN	SHOPPING CENTRE ALONG ANY OF ROUTES TO KWAMASHU HIGHWAY (M25) INTO NORTH ER'S WAY AND TO SOLDIER'S WAY TAXI RANK WARWICK AVENUE INTO CENTENARY ROAD
	INNER CIR (M25) RIGH	CLE ROUTES WITHIN NTUZUMA AS PER F	ROUTI D (M21	SHOPPING CENTRE ALONG ANY OF THE ES 1 TO 4 ABOVE INTO KWAMASHU HIGHWAY 1) INTO SEA COW LAKE ROAD RIGHT INTO S AS IN 1.1 ABOVE.
	INTO INANI	STATING POINT IN 1.1 ABOVE INTO KWA DA ROAD (M21) OFF RAMP LEFT INTO UW TO THE END POINTS AS IN 1.1		IU HIGHWAY (M25 RIGHT INTO THE N2 LEFT ROAD (M19) ALONG UMGENI ROAD AND
	N2 LEFT IN PROCEED	TO THE N3 ALONG THE N3 INTO OLD DU	TCH R	SHU HIGHWAY RIGHT INTO THE N2 ALONG THE ROAD (LEFT INTO CENTENARY ROAD AND ICE STREET RIGHT INTO SOLDIER'S WAY AND
	ROAD INTO RIGHT INTO SOLDIER'S WAY TAXI I) UMGENI ROAD LEFT INTO ARGYLE ROA D BAY TERRACE RIGHT INTO STANGER S WAY RIGHT INTO QUEEN STREET RIGHT	AD RIG STREE F INTC	SHU HIGHWAY (M25) INTO NORTH COAST GHT INTO BRICKHILL ROAD INTO POINT ROAD ET LEFT INTO ORDNANCE ROAD LEFT INTO O FIELD STREET AND PROCEED TO SOLDIER'S WARWICK AVENUE INTO CENTENARY ROAD
12.2	ANY OF TH LEFT INTO N2 ALONG JOHNS AVE	E INNER CIRCLE ROUTES 1 TO 4 WITHIN NTUZUMA ACCEDD ROAD RIGHT INTO K THE N2 LEFT INTO INANDA ROAD (M21) (NTUZ WAMA DFF R INTO	R KWANOZAZA SHOPPING CENTRE ALONG ZUMA TOWNSHIP ALONG ITHENDELE DRIVE ASHU HIGHWAY (M25) TURN RIGHT INTO THE AMP RIGHT INTO UMGENI ROAD (M19) INTO ST MOODIE STREET RIGHT INTO HILL STREET
	FROM THE ALONG THI RIGHT INTO AND FROM THE ROAD (M19 REGENT S ROAD RIGH INTO KYAL	E N2 INTO THE N3 INTO THE M13 RIGHT I D HILL STREET AND PROCEED TO THE E STARTING POINT ABOVE ALONG THE R D ALONG THE M19 RIGHT INTO OTTO VO TREET RIGHT INTO CHELSEA AVENUE LE IT INTO OLD MAIN ROAD RIGHT INTO TR AMI ROAD INTO CIRCUIT ROAD LEFT INT	NTO (ND PC DUTES LEK R EFT IN AFFOI O MAI	S INDICATED ABOVE RIGHT INTO THE N2 DLD MAIN ROAD RIGHT INTO MOODIE STREET DINT ON HILL STREET. S INDICATED ABOVE RIGHT INTO UMGENI COAD LEFT INTO SHEPSTONE ROAD LEFT INTO ITO CHELSEA AVENUE LEFT INTO ESCOM RD ROAD LEFT INTO HILLCLIMB ROAD LEFT LCOLM ROAD LEFT INTO ALBERT ROAD LEFT HT INTO MOODIE STREET RIGHT INTO HILL
		ND PROCEED TO THE TAXI RANK ON HILL		

		transport Department: Transport Province of KwaZulu-Natal	GAZETTE LGKZNG23-2017-SEP REGION: ALL
12.3	NTUZUMA	A TO VERULAM	
	ALONG AL LEFT INTO INTO R10	E STARTING POINT (ITHENDELE DRIVE TAXI RANK) NEAR KWANOZA NY OF THE INNER CIRCLE ROUTES WITHIN NTUZUMA TOWNSHIP AL O NTUZUMA ACCESS ROAD RIGHT INTO KWAMASHU HIGHWAY (M25 2 PASS WHITE HOUSE SHOPPING CENTRE ALONG R102 RIGHT INTO STREET AND PROCEED TO AN APPROVED TAXI RANK ON IRELAND	ONG ITHENDELE DRIVE) ALONG THE M25 LEFT) WICK STREET LEFT INTO
	ALONG TI INTO PHC	TIVE ROUTE HE SAME ROUTE ABOVE INTO NTUZUMA ACCESS ROAD INTO INDUS DENIX HIGHWAY LEFT INTO R102 AND PROCEED TO VERULAM AS PE	-
12.4		TION: NO PICKING UP OF PASSENGERS ON PHOENIX HIGHWAY.	
	FROM TH ALONG AI DRIVE LE HIGHWAY INTO TAN RAMP TO PROCEEL	E STARTING POINT (ITHENDELE DRIVE TAXI RANK)NEAR KWANOZAZ NY OF THE INNER CIRCLE ROUTES 1 TO 4 WITHIN NTUZUMA TOWNS FT INTO NTUZUMA ACCESS ROAD INTO INDUSTRIAL PARK ROAD LE ? RIGHT INTO INTO M41 LEFT INTO UMHLANGA ROCKS DRIVE INTO L IAGER WAY RIGHT INTO LAGOON DRIVE RIGHT INTO LIGHT HOUSE F THE M4 RIGHT INTO ARGYLE ROAD LEFT INTO UMGENI ROAD LEFT D TO THE RANK (S) AS PER ANY OF THE ROUTES (1.1 TO 1.5) ALTERN LEFT INTO THE N2 RIGHT INTO THE M41 AND PROCEED AS PER THE	CHIP ALONG ITHENDELE FT INTO PHOENIX IGHTHOUSE ROAD LEFT ROAD LEFT INTO AN ON INTO UMGENI ROAD AND NATIVE ROUTE ALONG
12.5	ROAD INT ROAD AL	OLDIER'S WAY TAXI RANK RIGHT INTO FIELD STREET INTO ALBERT S TO NORTH COAST ROAD INTO KWAMASHU HIGHWAY (M25) LEFT INTO ONG NTUZUMA ACCESS ROAD RIGHT INTO ITHENDELE DRIVE AND F NY OF THE INNER CIRLE ROUTES WITHIN NTUZUMA.	O NTUZUMA ACCESS
	ALBERT S	INTENARY ROAD TAXI RANK RIGHT INTO MARKET ROAD LEFT INTO A STREET INTO UMGENI ROAD INTO NORTH COAST ROAD INTO KWAM. CEED TO THE END POINT ALONG ROUTES IN 5.1 ABOVE.	
	CANONG/ LEOPOLD	OLDIER'S WAY TAXI RANK RIGHT INTO FIELD STREET LEFT INTO LEO ATE ROAD OR FROM CENTENARY ROAD TAXI RANK RIGHT INTO MAR O STREET INTO CANONGATE ROAD INTO THE WESTERN FREEWAY (N AMASHU HIGHWAY (M25) AND PROCEED TO THE END POINT ALONG	RKET ROAD RIGHT INTO N3) INTO THE N2 LEFT
12.6	FROM KW ROAD, IN TO THE R 6.1.1 ALTE FROM KW ROAD, IN UMBHALA INNER CII NEAR BHI 6.2. BEST FROM BE PROCEEL ITHENDEI 6.3. KWAM FROM KW HIGHWAY TO ANY C	SHU TO NTUZUMA VAMASHU MAIN TAXI RANK ON MALANDELA ROAD, INTO BHEJANE RO TO ITHENDELE DRIVE AND PROCEED TO THE INNER CIRCLE ROUTE VANK ON ITHENDELE DRIVE NEAR BHEKUZULU DRIVE. ERNATIVE ROUTE VAMASHU MAIN TAXI RANK ON MALANDELA ROAD, INTO BHEJANE RO TO UNDIYAZANA GROVE, INTO INGCEBO DRIVE, RIGHT INTO IBHUCU ANE, RIGHT INTO IHOBHE AVENUE, LEFT INTO ITHENDELE DRIVE ANI RCLE ROUTES WITHIN NTUZUMA TAKE-OUT AND TO THE END POINT EKUZULU DROVE. 'ER'S TAXI RANK TO NTUZUMA STER'S TAXI RANK, LEFT INTO NTUZUMA ACCESS ROAD, RIGHT INTO D TO ANY OF THE INNER CIRCLE ROUTE(S) 1 TO 4 ABOVE, AND TO TH LE DRIVE AND BHEKUZULU DRIVE TAXI RANK. MASHU CROSSROADS TO NTUZUMA VAMASHU CROSSROADS TO NTUZUMA / (M25), LEFT INTO NTUZUMA ACCESS ROAD, RIGHT INTO JF THE INNER CIRCLE ROUTE(S) 1 TO 4 ABOVE, UNTIL THE END POIN JF THE INNER CIRCLE ROUTE(S) 1 TO 4 ABOVE, UNTIL THE END POIN JLU DRIVE TAXI RANK.	S WITHIN NTUZUMA AND OAD, LEFT INTO NYALA J DRIVE, RIGHT INTO D PROCEED TO THE ON ITHENDELE DRIVE O ITHENDELE DRIVE AND HE END POINT ON LEFT INTO KWAMASHU E DRIVE AND PROCEED

	transport Department: Transport Province of KwaZulu-Natal		GAZETTE LGKZNG23-2017-SEP REGION: ALL
1)	Application Number: APP0092128	2)	Gazette Number: LGKZNG23-2017-SEP
3)	Applicant: M MAJOLA ID NO. 5307065514089 Association: ESTCOURT DISTRICT TAXI ASSOCIATION	4)	Applicant Address: PO BOX 168 ESTCOURT KWAZULU-NATAL 3310
5)	Existing Licence Holder: NOT APPLICABLE ID NO. NOT APPLICABLE	6)	Existing Licence Holder Address: NOT APPLICABLE
7)	Type of application: NEW OPERATING LICENCE	8)	Operating Licence Number: LGKZN0303000599
9)	Vehicle Type: MINIBUS	10)	1 X 15 (SEATED) + 0 (STANDING)
11)	Region: UTHUKELA		
12.1	FROM APPROVED TAXI RANK IN MABHALONINI, INT INTO ALBERT STREET, RIGHT INTO PHILLIP STREE STREET TAXI RANK AND RETURN ALONG THE FOR	T, INT	O ALEXANDRA STREET, INTO ALEXANDRA

2			transport Department: Transport Province of KwaZulu-Na			GAZETTE LGKZNG23-2017-SEP REGION: ALL
1)	Appli	cation N	Number: APP0092131		2)	Gazette Number: LGKZNG23-2017-SEP
3)	ID NO	. 64022	_ GOBA 35654086 CATOR-MANOR TAXI AS	SOCIATION	4)	Applicant Address: 1158 DUNBER RD 21 STREET WARD 29, CATOR MANOR DURBAN, KWA ZULU NATAL KWA-ZULU NATAL 4031
5)			nce Holder: NOT APPLIC APPLICABLE	ABLE	6)	Existing Licence Holder Address: NOT APPLICABLE
7)	Туре	of appli	cation: NEW OPERATING	G LICENCE	8)	Operating Licence Number: NOTAVAILABLE
9)	Vehic	le Туре	: MINIBUS TAXI		10)	1 X 9-16 (SEATED) + 0 (STANDING)
11)	Regio	n: DUR	BAN CENTRAL			
12.1		WARD . XI STO		NO. 70 (DURBAR R	OAD)	CATO MANOR TO DURBAN (VICTORIA STREET
	BE RC IN RC ST	ELLAIR DAD, LE TO AN (DAD SO REET F	ROAD, RIGHT INTO JAN S FT INTO AN ONRAMP TO DFF-RAMP T BEREA ROA UTH, INTO BEREA ROAD	SMUTS HIGHWAY, THE WESTERN F D NORTH, RIGHT , INTO WEST STR	LEFT REEW INTO EET LI	ROAD, RIGHT INTO WIGGINS ROAD, LEFT INTO INTO BRICKFIELD ROAD, LEFT INTO RANDLES VAY (N3), EASTBOUND, ALONG THE N3, LEFT BOTANIC GARDENS ROAD, LEFT INTO BEREA .EFT INTO FIELD STREET LEFT INTO QUEENS POINT ON VICTORIA STREET OPPOSITE
	FR FR GA LE WI	OM RA ANCOI ALE STF FT INT(EST ST	S ROAD, LEFT INTO UME REET, RIGHT INTO MOOF O CANONGATE ROAD AN REET}] - LEFT INTO FIELI	BILO ROAD [RIGHT RE ROAD, LEFT INT ID PROCEED TO C D STREET, LEFT IN	INTO FO WA ANON NTO Q	ROAD, LEFT INTO BOOTH ROAD INTO DEREA ROAD INTO WEST STREET OR INTO ARWICK AVENUE {ALONG WARWICK AVENUE, NGATE SOUTH TAXI RANK} OR {RIGHT INTO QUEEN STREET, RIGHT INTO VICTORIA STREET LDIERS WAY BUS RANK.
	RE	STRIC	TED FROM PICKING UP A	ALONG BEREA RO	AD SC	OUTH AND WEST STREET

		transport Department: Transport Province of KwaZulu-Natal	GAZETTE LGKZNG23-2017-SEP REGION: ALL
12.2	ENSIMBII	NI (PUTNEY PLACE) TO DURBAN (VICTORIA STREET TAXI STOP).	
	PLACE/ST DUNBAR HIGHWAY WESTERI NORTH, F INTO WES	E STARTING POINT AT THE INTERSECTION OF NUBIAN AVENUE / FAFFORD CRESCENT, ALONG NUBIAN AVENUE, LEFT INTO BORO ROAD, RIGHT INTO WIGGINS ROAD, LEFT INTO BELLAIR ROAD, R / LEFT INTO BRICKFIELD ROAD, LEFT INTO RANDLES ROAD, LEFT N FREEWAY (N3)EASTBOUND, ALONG THE N3, LEFT INTO AN OFF RIGHT INTO BOTANIC GARDENS ROAD, LEFT INTO BEREA ROAD S ST STREET, LEFT INTO FIELD STREET, LEFT INTO QUEENS STREET FO THE END POINT OF VICTORIA STREET OPPOSITE SOLDIER'S V	UGH ROAD, LEFT INTO RIGHT INTO JAN SMUTS I INTO AN ON-RAMP TO THE F-RAMP TO BEREA ROAD SOUTH, INTO BEREA ROAD ET, RIGHT INTO VICTORIA
	ALTERNA	ATIVE	
	PLACE/ST DUNBAR INTO BER WARWICH CANONG QUEEN S SOLDIER' (CANONG AVENUE / ROAD, LE WESTERN NORTH, II	HE STARTING POINT AT THE INTERSECTION OF NUBIAN AVENUE FAFFORD CRESCENT, ALONG NUBIAN AVENUE, RIGHT INTO BOR ROAD, LEFT INTO BOOTH ROAD, INTO FRANCOIS ROAD, LEFT IN REA ROAD INTO WEST STREET OR INTO GALE STREET, RIGHT IN & AVENUE {ALONG WARWICK AVENUE, LEFT INTO CANONGATE F ATE SOUTH TAXI RANK} OR RIGHT INTO WEST STREET} LEFT INT TREET, RIGHT INTO VICTORIA STREET TO THE END POINT ON VI 'S WAY BUS RANK. INWARD JOURNEY - FROM ENSIMBINI (PUTNE GATE SOUTH TAXI RANK)FROM THE STARTING POINT AT THE INT AND PUTNEY PLACE/STAFFORD CRESCENT, ALONG NUBIAN AVI FT INTO DUNBAR ROAD, RIGHT INTO WIGGINS ROAD, LEFT INTO N FREEWAY(N3), EASTBOUND, ALONG THE N3, LEFT INTO AN OFF NTO OLD DUTCH ROAD, RIGHT INTO MARKET ROAD, RIGHT INTO ATE ROAD AND PROCEED TO THE END POINT AT CANONGATE R	OUGH ROAD, RIGHT INTO TO UMBILO ROAD (RIGHT TO MOORE ROAD, LEFT INTO ROAD AND PROCEED TO TO FIELD STREET, LEFT INTO CTORIA STREET OPPOSITE EY PLACE) TO DURBAN ERSECTION OF NUBIAN ENUE, LEFT INTO BOROUGH AN ON-RAMP TO THE F-RAMP TO BEREA ROAD LEOPOLD STREET, INTO
	RESTRIC	TED FROM PICKING UP ALONG BEREA ROAD SOUTH AND WEST	STREET.
	RETURN		
	ROAD, IN ROAD, LE RIGHT IN NUBIAN A PUTNEY F	NONGATE SOUTH TAXI RANK (DURBAN) TO: ENSIMBINI (PUTNEY TO THE WESTERN FREEWAY, (N3), WESTBOUND LEFT INTO AN C FT INTO BRICKFIELD ROAD, RIGHT INTO JAN SMUTS HIGHWAY, L TO WIGGINS ROAD, LEFT INTO DUNBAR ROAD, RIGHT INTO BORG VENUE AND PROCEED TO THE END POINT AT THE INTERSECTIC PLACE AND STAFFORD CRESCENT. JOURNEY - FROM VICTORIA STREET TAXI STOP TO STARTING PO	DFF-RAMP TO BRICKFIELD LEFT INTO BELLAIR ROAD, DUGH ROAD, RIGHT INTO DN OF NUBIAN AVENUE AND

	transport Department: Transport	GAZETTE LGKZNG23-2017-SEP
	Province of KwaZulu-Natal	REGION: ALL
12.3	FROM RANK NO.70 DUNBAR ROAD, ALONG DUNBAR ROAD, CROSS OVER VIEW ROAD, LEFT INTO SUNDERLAND ROAD, LEFT INTO UMKUBAAN DRIV UMKUBAAN DRIVE, RIGHT INTO RIDGE VIEW ROAD, RIGHT INTO BOOTH R ROAD, AND PROCEED ALONG BELLAIR ROAD TO THE RANK ON BELLAIR F BELLAIR ROAD, RIGHT INTO JAN SMUTS HIGHWAY, LEFT INTO BRICKFIEL ROAD, LEFT INTO AN ON-RAMP TO THE WESTERN FREEWAY (N3), EASTB INTO AN OFF-RAMP TO BEREA ROAD NORTH INTO OLD DUTCH ROAD, RIG RIGHT INTO LEOPOLD STREET, INTO CANONGATE SOUTH TAXI RANK.	/E, RETURN ALONG ROAD, LEFT INTO BELLAIR ROAD, AND PROCEED ALONG D ROAD, LEFT INTO RANDLES OUND, ALONG THE N3, LEFT
	ALTERNATIVE RIGHT INTO BOTANIC GARDENS ROAD, LEFT INTO BEREA ROAD SOUTH, WEST STREET, LEFT INTO FIELD STREET, LEFT INTO QUEEN STREET, RIC TO THE END POINT ON VICTORIA STREET OPPOSITE SOLDIERS WAY BUS 4.2 OR 4.4	GHT INTO VICTORIA STREET
	RETURN FROM VICTORIA STREET TAXI STOP TO STARTING POINT: RANK NO: 70 (E MANORS.	-
	FROM PICK UP POINT ON VICTORIA STREET, RIGHT INTO QUEEN STREET STREET, LEFT INTO LEOPOLD STREET, INTO CANONGATE ROAD INTO TH WESTBOUND, LEFT INTO AN OFF-RAMP TO BRICKFIELD ROAD, LEFT INTO JAN SMUTS HIGHWAY, LEFT INTO BELLAIR ROAD, RIGHT INTO WIGGINS R ROAD, ALONG DUNBAR ROAD AND PROCEED TO RANK NO: 70 DUNBAR.	E WESTERN FREEWAY (N3), D BRICKFIELD, RIGHT INTO
	INTO GALE STREET, RIGHT INTO MOORE ROAD, LEFT INTO WARWICK AVI AVENUE, LEFT INTO CANONGATE ROAD AND PROCEED TO CANONGATE RETURN AS PER 4.2	
	FROM CANONGATE SOUTH TAXI RANK, INTO CANONGATE ROAD, INTO W WESTBOUND, LEFT INTO CANONGATE ROAD, INTO AN OFF-RAMP TO BRI JAN SMUTS HIGHWAY, LEFT INTO BELLAIR ROAD PROCEED LEFT INTO BC RIDGE VIEW ROAD, LEFT INTO SUNDERLAND ROAD, LEFT INTO UMKUBAA UMKUBAAN DRIVE, RIGHT INTO RIDGE VIEW ROAD, ACROSS BOOTH ROA PROCEED TO RANK NO: 70 ON DUNBAR ROAD.	CKFIELD ROAD, RIGHT INTO OOTH ROAD, LEFT INTO AN DRIVE, RETURN ALONG
12.4	FROM RANK NO.70 (DUNBAR ROAD) CATO MANOR TO DURBAN (CANONG FROM RANK NO.70 ON DUNBAR ROAD, ALONG DUNBAR ROAD, RIGHT INT BELLAIR ROAD, RIGHT INTO JAN SMUTS HIGHWAY, LEFT INTO BRICKFIEL ROAD, LEFT INTO AN ON-RAMP TO THE WESTERN FREEWAY, (N3), EASTE LEFT INTO AN OFF-RAMP TO BEREA ROAD NORTH, ALONG BEREA ROAD ROAD, RIGHT INTO MARKET ROAD, RIGHT INTO LEOPOLD STREET, INTO (PROCEED TO THE END POINT AT CANONGATE SOUTH TAXI RANK. RETUF CANONGATE ROAD SOUTH TAXI RANK (DURBAN) TO STARTING POINT: R/ CATO MANOR. INTO CANONGATE ROAD, INTO WESTERN FREEWAY (N3), OFF-RAMP TO BRICKFIELD ROAD, LEFT INTO BRICKFIELD ROAD, RIGHT IN LEFT INTO BELLAIR ROAD, RIGHT INTO WIGGINS ROAD, LEFT INTO DUNB, ROAD AND PROCEED TO RANK NO:70 ON DUNBAR ROAD. RETURN JOURN TAXI STOP TO STARTING POINT: RANK NO:70 (DUNBAR ROAD) CATO MAN VICTORIA STREET, RIGHT INTO QUEEN STREET, RIGHT INTO RUSSEL STF STREET, INTO CANONGATE ROAD, ILFT INTO BRICKFIELD ROAD, RIGHT IN LEFT INTO BELLAIR ROAD, RIGHT INTO QUEEN STREET, RIGHT INTO RUSSEL STF STREET, INTO CANONGATE ROAD, ILFT INTO BRICKFIELD ROAD, RIGHT IN DORA STREET, RIGHT INTO QUEEN STREET, RIGHT INTO RUSSEL STF STREET, INTO CANONGATE ROAD, LEFT INTO BRICKFIELD ROAD, RIGHT IN LEFT INTO BELLAIR ROAD, RIGHT INTO WIGGINS ROAD, LEFT INTO DUNB, ROAD AND PROCEED TO RANK NO:70 ON DUNBAR ROAD.	TO WIGGINS ROAD, LEFT INTO D ROAD, LEFT INTO RANDLES BOUND, (N3), ALONG THE N3, NORTH, INTO OLD DUTCH CANONGATE ROAD AND RN JOURNEY - FROM ANK NO:70 (DURBAR ROAD) WESTBOUND, LEFT INTO AN NTO JAN SMUTS HIGHWAY, AR ROAD, ALONG DUNBAR JEY - FROM VICTORIA STREET IOR.FROM VICTORIA STREET IOR.FROM PICK UP POINT ON REET, LEFT INTO LEOPOLD (ESTBOUND, LEFT INTO AN NTO JAN SMUTS HIGHWAY,

		transport Department: Transport Province of KwaZulu-Natal		LGKZN	ZETTE IG23-2017-SEP N: ALL
1)	Application N	umber: APP0092135	2)	Gazette Number: LGKZNG23	3-2017-SEP
3)	Applicant: S M ID NO. 691016 Association: E	IWELI 5353081 BESTER TAXI ASSOCIATION	4)	Applicant Address: E1378 ITHENDELE RD NTUZYMA T/SHIP, DURBAN KWA ZULU NATAL 4359	
5)	Existing Licen ID NO. NOT A	ICE Holder: NOT APPLICABLE PPLICABLE	6)	Existing Licence Holder Add NOT APPLICABLE	dress:
7)	Type of applic	ation: NEW OPERATING LICENCE	8)	Operating Licence Number:	NOTAVAILABLE
9)	Vehicle Type:	MINIBUS TAXI	10)	1 X 9-16 (SEATED) + 0 (STAN	NDING)
11)	Region: GREA	TER NORTH			
12.1	CONNAUG LEOPOLD	RANK, CORNER OF NTUZUMA ACCESS R HT BRIDGE, UMGENI ROAD, SOLDIER'S W STREET, RIGHT INTO WARWICK AVENUE RANK ON ETNA LANE.	VAY T	AXI RANK, ALTERNATIVELY, I	RIGHT INTO
	INTO ALBE	A LANE TAXI RANK (421), LEFT INTO WAF RT STREET, INTO UMGENI ROAD, INTO N HT INTO NTUZUMA ACCESS ROAD AND P	IORTH	I COAST ROAD, INTO KWAMA	ASHU HIGHWAY
	INTO MARI SPAGHETT	A LANE TAXI RANK (421), LEFT INTO WAF KET ROAD, RIGHT INTO LEOPOLD STREE TI JUNCTION, N2 NORTH, KWAMASHU HIG RS TAXI RANK, RANK 403.	T, INT	O CANONGATE ROAD, INTO	THE N3,
	LEFT INTO	A LANE TAXI RANK, RANK 421, LEFT INTO ALBERT STREET, INTO UMGENI ROAD, S STREET, INTO CANNOGATE ROAD, INTO	OLDI	ERS WAY, INTO FIELD STREE	T, LEFT INTO
12.2	FROM BES (KWAMASH INTO INAN ROAD, INT RESTRICT NO PICKIN ALTERNAT UMGENI R	IG UP PASSENGERS ON UMGENI ROAD (I IVELY OAD, RIGHT INTO LEOPOLD STREET, RIG	ER OF ITO TH IGHT I NK NC M19) A .HT IN	NTUZUMA ACCESS ROAD AI HE OFF-RAMP TO INANDA RC NTO NORTH COAST ROAD, II 0.370 ON SOLDIER'S WAY. AND INANDA ROAD (M21). TO WARWICK AVENUE AND F	DAD (M21), LEFT NTO UMGENI
40.0		EFT TO ETNA LANE TAXI RANK, RANK NO			
12.3	FROM BES (KWAMASH (M19), ALO RIGHT INT SOLDIER'S SOLDIER'S ALTERNAT ORDNANC AND PROC	E ROAD, INTO LEOPOLD STREET, RIGHT EED TO ETNA LANE TAXI RANK, RANK NO	r of NDA F Right Strei It int	NTUZUMA ACCESS ROAD AN ROAD OFF-RAMP, LEFT INTO TINTO BRICKHILL ROAD, INTO ET, LEFT INTO ORDNANCE RO O FIELD STREET AND PROCI	UMGENI ROAD O POINT ROAD, OAD, LEFT INTO EED TO FO ETNA LANE
		ERNATIVES. ION: {NO PICKING UP PASSENGERS ON \	JMGE	NI ROAD (M19) AND INANDA	ROAD (M21).

	transport Department: Transport Province of KwaZulu-Natal	GAZETTE LGKZNG23-2017-SEP REGION: ALL
12.4	BESTER TO RANK 421 VIA PHOENIX INDUSTRIAL PARK	
	FROM BESTERS TAXI RANK (RANK NO.403), CORNER OF NTUZUI (KWAMASHU HIGHWAY), INTO INDUSTRIAL PARK ROAD, RIGHT II DRIVE TO JUNCTION WITH M25, M25 BECOMING R102 AND PROC OUT IN ROUTE 1 ABOVE AND RETURN AS PER ALTERNATIVES 1,	NTO ABERDARE DRIVE INTO HUNSLET
12.5	INNERCIRCLE -AREA 3	
	FROM BESTERS TAXI RANK, CORNER OF NTUZUMA ACCESS RO ROAD, LEFT INTO BUNGEZI ROAD, RIGHT INTO NTETHE ROAD, R THANGO ROAD, INTO VILAKAZI ROAD, LEFT INTO MZOMUSHA RO ROAD AND PROCEED TO BESTERS TAXI RANK.	RIGHT INTO LWEMBU ROAD, INTO
	INNER CIRCLE - AREA 4 – OVERSPILL AREA	
	FROM BESTERS TAXI RANK, CORNER OF NTUZUMA ACCESS RO ACCESS ROAD, LEFT AT THE TRAFFIC CIRCLE INTO VEZI ROAD A RETURN ALONG VEZI ROAD, TURN RIGHT INTO NTUZUMA ACCES TAXI RANK.	AND PROCEED TO OVERSPILL AREA,
	INNERCIRCLE - AREA 1 - MADLALA ROAD	
	BESTERS RANK CORNER OF NTUZUMA ACCESS ROAD AND M25 INTO MADLALA STREET, RIGHT INTO (MTHOMBE ROAD AND RET RETURN) INTO MADLALA STREET, LEFT INTO NTUZUMA ACCESS TAXI RANK.	URN INTO ZABALAZA STREET AND
12.6	FROM BESTER TAXI RANK LEFT TO NTUZUMA ACCESS ROAD LE BRIDGE CITY INTERMODAL FACILITY.	EFT TO RAILWAY ROAD PROCEED TO

		Department: Transport Province of KwaZulu-Natal		GAZETTE LGKZNG23-2017-SEP REGION: ALL
1)	Applicatio	n Number: APP0092159	2)	Gazette Number: LGKZNG23-2017-SEP
3)	Applicant: ID NO. 810		2) 4)	Applicant Address: A1288 INANDA, NEWTOWN INANDA, DURBAN KWA ZULU NATAL 4309
5)		icence Holder: BR KUNENE 2265542080	6)	Existing Licence Holder Address: 70 CASTLEHILL NEWLANDS WEST KWAZULU NATAL KWA-ZULU NATAL 4037
7)	Type of ap	plication: NORMAL TRANSFER	8)	Operating Licence Number: LGKZN1403001280
9)		pe: MINIBUS	10)	1 X 15 (SEATED) + 0 (STANDING)
11) 12.1	<u>`</u>	REATER NORTH		
	ON-RAI TANNA ORDIN/ RIGHT OLD FC	ORT ROAD, LEFT M4, HENCE ALONG THE SAI	ROCK DAD O RIGH AXI RA	S DRIVE, LIGHTHOUSE ROAD, LEFT N-RAMP M4 SOUTH TO DURBAN, RIGHT T WARWICK AVENUE, RIGHT ALICE STREET, NK AND RETURN, LEFT FIELD STREET, RIGHT
12.2	A) FRO ROAD 2 INTO S STREE B) FRO ROAD 2 PLUM S FIRST 7 UMHLA TANNA SECON M4 OFF AROUN ON-RAI RIGHT ALFREI	TANGER STREET, RIGHT INTO ORDINANCE I T, RIGHT INTO GREY STREET, LEFT INTO PR M APPROVED TAXI RANK MDENI ROAD, CRC 20214, STIFANOT ROAD, ROAD 20114, LILLY F STREET 20108, ON M27 TO M4 OFF – RAMP S ALTERNATIVE. INGA ROCKS OFF-RAMP LEFT UMHLANGA RO GER WAY, LAGOON DRIVE, LIGHTHOUSE RC ID ALTERNATIVE. F-RAMP TO LA LUCIA MALL, LEFT INTO LINK F ID AT THE TAXI RANK ON ARMSTRONG AVEN MP ALONG M4 INTO STANGER STREET, RIGH INTO WARWICK AVENUE, RIGHT ALICE STRE D STREET TAXI RANK.	O TO R ROAD NOCODI ROAD OUTH OCKS DAD M ROAD NUE, F HT OR	OAD M27, M24 OFF RAMP SOUTH ALONG M4, INTO LEOPOLD STREET, RIGHT INTO ALICE EDWARD STREET TAXI RANK. LE ROAD TO ROAD 20250, LOVISA ROAD, 20113; LEMON ROAD 2028, CROCODILE ROAD, ALONG M4 TO - DRIVE, BECOMING LIGHTHOUSE ROAD, 4 SOUTH. LEFT ARMSTRONG AVENUE, AND TURN RIGHT LINK ROAD, RIGHT RODGE ROAD TO M4 DINANCE ROAD, INTO LEOPOLD STREET,
	FROM			ET, RIGHT INTO OLD FORT ROAD, LEFT INTO ALTERNATIVES SET OUT ABOVE IN REVERSE.

		transport Department: Transport Province of KwaZulu-Natal	GAZETTE LGKZNG23-2017-SEP REGION: ALL
12.3	WATERLO	DO TO VERULAM	
	STIFANA IN IRELAN (B). FROM LOVISA R	A AN APPROVED TAXI RANK IN CROCODILE ROAD, BAT RO T ROAD 20214, PYTHON ROAD, WOODPECKER ROAD TO M ND STREET AND RETURN ALONG THE SAME ROUTE. A APPROVED TAXI RANK IN MDENI ROAD, CROCODILE RO ROAD, 2028, CROCODILE ROAD, PLUM STREET 20108, ON M ND STREET AND RETURN ALONG THE SAME ROUTE.	127 ALONG M27 TO THE TAXI RANK DAD, TO ROAD 20250, ROAD 2026,
	FIRST AL	TERNATIVE	
	TEMPLE	IY OF THE ROUTES AS SET OUT IN PARAGRAPHS (A) AND VALLEY, GARLAND STREET, MOSS STREET, INTO IRELANI HE SAME ROUTE.	
	SECOND	ALTERNATIVE	
	IRELAND	TAXI RANK PROCEED TO SOUTH RIDGE, WATERLOO MPA	WAYBRIDGE, M27 TO WATERLOO.
12.4	WATERLO	OO TO PHOENIX PLAZA.	
	RÓAD 202 R102 TO	I AN APPROVED TAXI RANK IN CROCODILE ROAD, BAT RO 214, PYTHON ROAD, WOODPECKER ROAD TO M27 TO M4 PHOENIX HIGHWAY, PROCEED ALONG PHOENIX HIGHWA' URN ALONG THE SAME ROUTE.	ON RAMP SOUTH TO R79 OTTAWA
	20214, ST STREET (I APPROVED TAXI RANK IN MDENI ROAD, CROCODILE ROA TIFANAT ROAD, ROAD 20114, LILLY ROAD 20113, LEMON RO ON M27 TO M4 ON RAMP SOUTH TO R79, OTTAWA R102 TO HOENIX P1929 TAXI RANK AND RETURN ALONG THE SAMI	OAD 2028, CROCODILE ROAD, PLUM O PHOENIX HIGHWAY, PROCEED
12.5	PIESANG	TO KWAMASHU STATION.	
	INTO SIBI	NK ON ROAD 108466 (NEW ROAD) LEFT INTO ITHENDELE ISI ROAD, RIGHT BHEJANE ROAD, RIGHT MALANDELA ROA E ROUTE.	
12.6	PIESANG	TO DURBAN.	
	BECOMIN	NK ROAD 108466 (NEW ROAD) LEFT DALMENY ROAD, LEF IG ROAD 102 UMNGENI ROAD, SOLDIERS WAY TO SOLDIE REET, LEFT INTO LEOPOLD STREET TO CENTENARY ROA	RS WAY TAXI RANK, RIGHT INTO
	BECOMIN ROAD TH LEOPOLE	NK ROAD 108466 (NEW ROAD), LEFT DALMENY ROAD, LEI IG R102, M25, RIGHT ALONG N2 TO N2 OFF RAMP WITH IN IROUGH SPRINGFIELD PARK, RIGHT NORTH COAST ROAD O STREET WARWICK AVENUE TO CENTENARY ROAD TAXI GERS ALONG UMNGENI ROAD).	ANDA ROAD, LEFT M21 INANDA , BECOMING UMNGENI ROAD, RIGHT
	BECOMIN INTO UMI FIELD ST	NK ROAD 108466 (NEW ROAD), LEFT DALMENY ROAD LEF IG ROAD 102 M25, RIGHT N2 ALONG N2 TO ITS OFF RAMP NGENI M19 CONNAUGHT BRIDGE, UMNGENI ROAD SOLDIE REET, LEFT INTO LEOPOLD STREET, WARWICK AVENUE 1 ING UP OF PASSENGERS ALONG UMNGENI ROAD).	WITH M21 AND UMNGENI LEFT M19, ERS WAY TAXI RANK, RIGHT INTO

		transport		GAZETTE		
2		Transport		LGKZNG23-2017-SEP		
	SALANE SALAN	Province of KwaZulu-Natal		REGION: ALL		
1)	Application	n Number: APP0092169	2)	Gazette Number: LGKZNG23-2017-SEP		
3)	ID NO. 830	NM MKHIZE 7060627081 n: CATOR-MANOR TAXI ASSOCIATION	4)	Applicant Address: P O BOX 3546 DURBAN KWA-ZULU NATAL 4000		
5)		cence Holder: NOT APPLICABLE T APPLICABLE	6)	Existing Licence Holder Address: NOT APPLICABLE		
7)	Type of ap	plication: NEW OPERATING LICENCE	8)	Operating Licence Number: NOTAVAILABLE		
9)	Vehicle Ty	pe: MINIBUS TAXI	10)	1 X 9-16 (SEATED) + 0 (STANDING)		
11)	Region: DL	JRBAN CENTRAL				
12.1		INWARD JOURNEY- FROM RANK NO. 70 (DURBAR ROAD) CATO MANOR TO DURBAN (VICTORIA STREET TAXI STOP)				
	BELLAIF ROAD, I INTO AN ROAD S STREET	R ROAD, RIGHT INTO JAN SMUTS HIGHWA LEFT INTO AN ONRAMP TO THE WESTERN N OFF-RAMP T BEREA ROAD NORTH, RIGH	Y, LEFT I FREEV IT INTO REET L	ROAD, RIGHT INTO WIGGINS ROAD, LEFT INTO INTO BRICKFIELD ROAD, LEFT INTO RANDLES VAY (N3), EASTBOUND, ALONG THE N3, LEFT BOTANIC GARDENS ROAD, LEFT INTO BEREA .EFT INTO FIELD STREET LEFT INTO QUEENS POINT ON VICTORIA STREET OPPOSITE		
	FROM F FRANCO GALE S LEFT IN WEST S TO THE	TREET, RIGHT INTO MOORE ROAD, LEFT I ITO CANONGATE ROAD AND PROCEED TO STREET}] - LEFT INTO FIELD STREET, LEFT END POINT ON VICTORIA STREET OPPOS	HT INTO INTO WA CANON INTO C SITE SO	BEREA ROAD INTO WEST STREET OR INTO ARWICK AVENUE {ALONG WARWICK AVENUE, NGATE SOUTH TAXI RANK} OR {RIGHT INTO QUEEN STREET, RIGHT INTO VICTORIA STREET LDIERS WAY BUS RANK.		
	IRESTRI	CTED FROM PICKING UP ALONG BEREA F	KUAD SC	JUTH AND WEST STREET		

		transport Department: Transport Province of KwaZulu-Natal	GAZETTE LGKZNG23-2017-SEP REGION: ALL
12.2	ENSIMBI	NI (PUTNEY PLACE) TO DURBAN (VICTORIA STREET TAXI STOP).	
	PLACE/ST DUNBAR HIGHWAY WESTERN NORTH, F INTO WES	E STARTING POINT AT THE INTERSECTION OF NUBIAN AVENUE AND CAFFORD CRESCENT, ALONG NUBIAN AVENUE, LEFT INTO BOROUG ROAD, RIGHT INTO WIGGINS ROAD, LEFT INTO BELLAIR ROAD, RIGH / LEFT INTO BRICKFIELD ROAD, LEFT INTO RANDLES ROAD, LEFT IN N FREEWAY (N3)EASTBOUND, ALONG THE N3, LEFT INTO AN OFF-RA RIGHT INTO BOTANIC GARDENS ROAD, LEFT INTO BEREA ROAD SOL ST STREET, LEFT INTO FIELD STREET, LEFT INTO QUEENS STREET, TO THE END POINT OF VICTORIA STREET OPPOSITE SOLDIER'S WAY	H ROAD, LEFT INTO IT INTO JAN SMUTS TO AN ON-RAMP TO THE MP TO BEREA ROAD ITH, INTO BEREA ROAD RIGHT INTO VICTORIA
	ALTERNA	ATIVE	
	PLACE/ST DUNBAR INTO BER WARWICH CANONG/ QUEEN S SOLDIER' (CANONG AVENUE / ROAD, LE WESTERM NORTH, II	THE STARTING POINT AT THE INTERSECTION OF NUBIAN AVENUE AND TAFFORD CRESCENT, ALONG NUBIAN AVENUE, RIGHT INTO BOROUG ROAD, LEFT INTO BOOTH ROAD, INTO FRANCOIS ROAD, LEFT INTO EA ROAD INTO WEST STREET OR INTO GALE STREET, RIGHT INTO I (AVENUE {ALONG WARWICK AVENUE, LEFT INTO CANONGATE ROA ATE SOUTH TAXI RANK} OR RIGHT INTO WEST STREET} LEFT INTO F TREET, RIGHT INTO VICTORIA STREET TO THE END POINT ON VICTO S WAY BUS RANK. INWARD JOURNEY - FROM ENSIMBINI (PUTNEY F FATE SOUTH TAXI RANK)FROM THE STARTING POINT AT THE INTERS AND PUTNEY PLACE/STAFFORD CRESCENT, ALONG NUBIAN AVENU FT INTO DUNBAR ROAD, RIGHT INTO WIGGINS ROAD, LEFT INTO AN N FREEWAY(N3), EASTBOUND, ALONG THE N3, LEFT INTO AN OFF-RA NTO OLD DUTCH ROAD, RIGHT INTO MARKET ROAD, RIGHT INTO LEF ATE ROAD AND PROCEED TO THE END POINT AT CANONGATE ROAD	GH ROAD, RIGHT INTO UMBILO ROAD (RIGHT MOORE ROAD, LEFT INTO D AND PROCEED TO IELD STREET, LEFT INTO ORIA STREET OPPOSITE PLACE) TO DURBAN SECTION OF NUBIAN JE, LEFT INTO BOROUGH ON-RAMP TO THE AMP TO BEREA ROAD OPOLD STREET, INTO
	RESTRIC	TED FROM PICKING UP ALONG BEREA ROAD SOUTH AND WEST STR	EET.
	RETURN		
	ROAD, IN ROAD, LE RIGHT IN NUBIAN A PUTNEY F	NONGATE SOUTH TAXI RANK (DURBAN) TO: ENSIMBINI (PUTNEY PL. TO THE WESTERN FREEWAY, (N3), WESTBOUND LEFT INTO AN OFF- FT INTO BRICKFIELD ROAD, RIGHT INTO JAN SMUTS HIGHWAY, LEF TO WIGGINS ROAD, LEFT INTO DUNBAR ROAD, RIGHT INTO BOROUC VENUE AND PROCEED TO THE END POINT AT THE INTERSECTION OF PLACE AND STAFFORD CRESCENT. JOURNEY - FROM VICTORIA STREET TAXI STOP TO STARTING POINT	RAMP TO BRICKFIELD T INTO BELLAIR ROAD, GH ROAD, RIGHT INTO OF NUBIAN AVENUE AND

		transport Department: Transport Province of KwaZulu-Natal		GAZETTE LGKZNG23-2017-SEP REGION: ALL
12.3	VIEW ROA UMKUBAA ROAD, AN BELLAIR I ROAD, LE INTO AN (AD, LEFT INTO SUNDERLÁN AN DRIVE, RIGHT INTO RIDO ND PROCEED ALONG BELLA ROAD, RIGHT INTO JAN SMI EFT INTO AN ON-RAMP TO T OFF-RAMP TO BEREA ROAD	LONG DUNBAR ROAD, CROSS OVER E D ROAD, LEFT INTO UMKUBAAN DRIVE SE VIEW ROAD, RIGHT INTO BOOTH RC IR ROAD TO THE RANK ON BELLAIR RC JTS HIGHWAY, LEFT INTO BRICKFIELD HE WESTERN FREEWAY (N3), EASTBO O NORTH INTO OLD DUTCH ROAD, RIGH O CANONGATE SOUTH TAXI RANK.	E, RETURN ALONG DAD, LEFT INTO BELLAIR OAD, AND PROCEED ALONG ROAD, LEFT INTO RANDLES UND, ALONG THE N3, LEFT
	WEST ST	TO BOTANIC GARDENS RO/ REET, LEFT INTO FIELD STF END POINT ON VICTORIA ST	AD, LEFT INTO BEREA ROAD SOUTH, IN REET, LEFT INTO QUEEN STREET, RIGH REET OPPOSITE SOLDIERS WAY BUS F	HT INTO VICTORIA STREET
	MANORS. FROM PIC STREET, WESTBOU JAN SMU ROAD, AL	CK UP POINT ON VICTORIA LEFT INTO LEOPOLD STREI UND, LEFT INTO AN OFF-RA TS HIGHWAY, LEFT INTO BE ONG DUNBAR ROAD AND F LE STREET, RIGHT INTO MO	TO STARTING POINT: RANK NO: 70 (DU STREET, RIGHT INTO QUEEN STREET, ET, INTO CANONGATE ROAD INTO THE MP TO BRICKFIELD ROAD, LEFT INTO E ELLAIR ROAD, RIGHT INTO WIGGINS RO PROCEED TO RANK NO: 70 DUNBAR.	RIGHT INTO RUSSEL WESTERN FREEWAY (N3), BRICKFIELD, RIGHT INTO DAD, LEFT INTO DUNBAR NUE, [ALONG WARWICK
	RETURN FROM CA WESTBOU JAN SMU RIDGE VII UMKUBA	AS PER 4.2 NONGATE SOUTH TAXI RAI UND, LEFT INTO CANONGA TS HIGHWAY, LEFT INTO BE EW ROAD, LEFT INTO SUND	DAD AND PROCEED TO CANONGATE S NK, INTO CANONGATE ROAD, INTO WE I'E ROAD, INTO AN OFF-RAMP TO BRICI ELLAIR ROAD PROCEED LEFT INTO BOO GERLAND ROAD, LEFT INTO UMKUBAAN GE VIEW ROAD, ACROSS BOOTH ROAD BAR ROAD.	STERN FREEWAY N3, KFIELD ROAD, RIGHT INTO OTH ROAD, LEFT INTO N DRIVE, RETURN ALONG
12.4	FROM RA FROM RA BELLAIR I ROAD, LE LEFT INTO ROAD, RIO PROCEEL CANONGA CATO MA OFF-RAM LEFT INTO ROAD AN TAXI STO VICTORIA STREET, OFF-RAM LEFT INTO	ANK NO.70 (DUNBAR ROAD) NK NO.70 ON DUNBAR ROA ROAD, RIGHT INTO JAN SMI EFT INTO AN ON-RAMP TO T O AN OFF-RAMP TO BEREA GHT INTO MARKET ROAD, F D TO THE END POINT AT CA ATE ROAD SOUTH TAXI RAN NOR. INTO CANONGATE ROAD, LE O BELLAIR ROAD, RIGHT IN ID PROCEED TO RANK NO:7 P TO STARTING POINT: RAN A STREET, RIGHT INTO QUE INTO CANONGATE ROAD, IF INTO CANONGATE ROAD, IF	CATO MANOR TO DURBAN (CANONGA D, ALONG DUNBAR ROAD, RIGHT INTO JTS HIGHWAY, LEFT INTO BRICKFIELD HE WESTERN FREEWAY, (N3), EASTBO ROAD NORTH, ALONG BEREA ROAD N RIGHT INTO LEOPOLD STREET, INTO C/ NONGATE SOUTH TAXI RANK. RETURN K (DURBAN) TO STARTING POINT: RAI DAD, INTO WESTERN FREEWAY (N3), W EFT INTO BRICKFIELD ROAD, RIGHT INT TO WIGGINS ROAD, LEFT INTO DUNBAI NK NO:70 (DUNBAR ROAD) CATO MANO EN STREET, RIGHT INTO RUSSEL STRE NTO THE WESTERN FREEWAY (N3) WE EFT INTO BRICKFIELD ROAD, RIGHT INT TO WIGGINS ROAD, LEFT INTO DUNBAI	D WIGGINS ROAD, LEFT INTO ROAD, LEFT INTO RANDLES DUND, (N3), ALONG THE N3, IORTH, INTO OLD DUTCH ANONGATE ROAD AND N JOURNEY - FROM NK NO:70 (DURBAR ROAD) /ESTBOUND, LEFT INTO AN FO JAN SMUTS HIGHWAY, R ROAD, ALONG DUNBAR EY - FROM VICTORIA STREET DR.FROM PICK UP POINT ON EET, LEFT INTO LEOPOLD STBOUND, LEFT INTO AN FO JAN SMUTS HIGHWAY,

			transport Department: Transport Province of KwaZulu-Na	_ tal		GAZETTE LGKZNG23-2017-SEP REGION: ALL
1)	Ар	plication N	umber: APP0092172		2)	Gazette Number: LGKZNG23-2017-SEP
3)	ĪD	plicant: NI NO. 83070 sociation:		SOCIATION	4)	Applicant Address: P O BOX 3546 DURBAN KWA-ZULU NATAL 4000
5)			nce Holder: NOT APPLIC. APPLICABLE	ABLE	6)	Existing Licence Holder Address: NOT APPLICABLE
7)	Ту	pe of appli	cation: NEW OPERATING	LICENCE	8)	Operating Licence Number: NOTAVAILABLE
9)	Ve	hicle Type	: MINIBUS TAXI		10)	1 X 9-16 (SEATED) + 0 (STANDING)
11)	Re	gion: DUR	BAN CENTRAL			
12.1		INWARD . TAXI STO		IO. 70 (DURBAR R	OAD)	CATO MANOR TO DURBAN (VICTORIA STREET
		BELLAIR I ROAD, LE INTO AN (ROAD SO STREET F	ROAD, RIGHT INTO JAN S FT INTO AN ONRAMP TO DFF-RAMP T BEREA ROA UTH, INTO BEREA ROAD	SMUTS HIGHWAY, THE WESTERN FI D NORTH, RIGHT , INTO WEST STRE	LEFT REEW INTO EET LI	ROAD, RIGHT INTO WIGGINS ROAD, LEFT INTO INTO BRICKFIELD ROAD, LEFT INTO RANDLES VAY (N3), EASTBOUND, ALONG THE N3, LEFT BOTANIC GARDENS ROAD, LEFT INTO BEREA LEFT INTO FIELD STREET LEFT INTO QUEENS POINT ON VICTORIA STREET OPPOSITE
		FROM RA FRANCOI GALE STF LEFT INTO WEST ST	S ROAD, LEFT INTO UMB REET, RIGHT INTO MOOR D CANONGATE ROAD AN REET}] - LEFT INTO FIELD	ILO ROAD [RIGHT E ROAD, LEFT INT D PROCEED TO C D STREET, LEFT IN	INTO TO WA ANON ITO Q	ROAD, LEFT INTO BOOTH ROAD INTO DEREA ROAD INTO WEST STREET OR INTO ARWICK AVENUE {ALONG WARWICK AVENUE, NGATE SOUTH TAXI RANK} OR {RIGHT INTO QUEEN STREET, RIGHT INTO VICTORIA STREET LDIERS WAY BUS RANK.
		RESTRIC	TED FROM PICKING UP A	LONG BEREA ROA	AD SC	OUTH AND WEST STREET

		transport Department: Transport Province of KwaZulu-Natal		GAZETTE LGKZNG23-2017-SEP REGION: ALL
12.2	ENSIMBI	NI (PUTNEY PLACE) TO DURBAN (VICTOR	IA STREET TAXI STOP).	
	PLACE/ST DUNBAR HIGHWAY WESTERI NORTH, F INTO WES	E STARTING POINT AT THE INTERSECTIO CAFFORD CRESCENT, ALONG NUBIAN AV ROAD, RIGHT INTO WIGGINS ROAD, LEFT I LEFT INTO BRICKFIELD ROAD, LEFT INT N FREEWAY (N3)EASTBOUND, ALONG TH RIGHT INTO BOTANIC GARDENS ROAD, LE ST STREET, LEFT INTO FIELD STREET, LE TO THE END POINT OF VICTORIA STREET	ENUE, LEFT INTO BOROUGI INTO BELLAIR ROAD, RIGH O RANDLES ROAD, LEFT IN E N3, LEFT INTO AN OFF-RA FT INTO BEREA ROAD SOU FT INTO QUEENS STREET,	H ROAD, LEFT INTO T INTO JAN SMUTS TO AN ON-RAMP TO THE MP TO BEREA ROAD TH, INTO BEREA ROAD RIGHT INTO VICTORIA
	ALTERNA	ATIVE		
	PLACE/ST DUNBAR INTO BER WARWICH CANONG, QUEEN S SOLDIER (CANONG AVENUE / ROAD, LE WESTERI NORTH, II	E STARTING POINT AT THE INTERSECTION AFFORD CRESCENT, ALONG NUBIAN AV ROAD, LEFT INTO BOOTH ROAD, INTO FR EA ROAD INTO WEST STREET OR INTO ON AVENUE {ALONG WARWICK AVENUE, LE ATE SOUTH TAXI RANK} OR RIGHT INTO N TREET, RIGHT INTO VICTORIA STREET TO S WAY BUS RANK. INWARD JOURNEY - F ATE SOUTH TAXI RANK)FROM THE STAR AND PUTNEY PLACE/STAFFORD CRESCE FT INTO DUNBAR ROAD, RIGHT INTO WIC N FREEWAY(N3), EASTBOUND, ALONG TH NTO OLD DUTCH ROAD, RIGHT INTO MAR ATE ROAD AND PROCEED TO THE END P	ENUE, RIGHT INTO BOROUG ANCOIS ROAD, LEFT INTO U GALE STREET, RIGHT INTO N EFT INTO CANONGATE ROA VEST STREET} LEFT INTO F D THE END POINT ON VICTO ROM ENSIMBINI (PUTNEY F TING POINT AT THE INTERS NT, ALONG NUBIAN AVENU GGINS ROAD, LEFT INTO AN E N3, LEFT INTO AN OFF-RA KET ROAD, RIGHT INTO LEG	GH ROAD, RIGHT INTO JMBILO ROAD (RIGHT MOORE ROAD, LEFT INTO D AND PROCEED TO IELD STREET, LEFT INTO ORIA STREET OPPOSITE LACE) TO DURBAN ECTION OF NUBIAN E, LEFT INTO BOROUGH ON-RAMP TO THE MP TO BEREA ROAD OPOLD STREET, INTO
	RESTRIC	TED FROM PICKING UP ALONG BEREA RO	OAD SOUTH AND WEST STR	EET.
	RETURN			
	ROAD, IN ROAD, LE RIGHT IN NUBIAN A PUTNEY I	NONGATE SOUTH TAXI RANK (DURBAN) TO THE WESTERN FREEWAY, (N3), WEST FT INTO BRICKFIELD ROAD, RIGHT INTO TO WIGGINS ROAD, LEFT INTO DUNBAR F VENUE AND PROCEED TO THE END POIN PLACE AND STAFFORD CRESCENT. JOURNEY - FROM VICTORIA STREET TAX	BOUND LEFT INTO AN OFF- JAN SMUTS HIGHWAY, LEF ROAD, RIGHT INTO BOROUG IT AT THE INTERSECTION C	RAMP TO BRICKFIELD FINTO BELLAIR ROAD, H ROAD, RIGHT INTO F NUBIAN AVENUE AND

Transport Province of KwaZulu-Natal 12.3 FROM RANK NO.70 DUNBAR ROAD, ALONG DUNBAR ROAD, VIEW ROAD, LEFT INTO SUNDERLAND ROAD, LEFT INTO UM UMKUBAAN DRIVE, RIGHT INTO RIDGE VIEW ROAD, RIGHT ROAD, RI	
VIEW ROAD, LEFT INTO SUNDERLAND ROAD, LEFT INTO UM	
ROAD, AND PROCEED ALONG BELLAIR ROAD TO THE RANK BELLAIR ROAD, RIGHT INTO JAN SMUTS HIGHWAY, LEFT INT ROAD, LEFT INTO AN ON-RAMP TO THE WESTERN FREEWA' INTO AN OFF-RAMP TO BEREA ROAD NORTH INTO OLD DUT RIGHT INTO LEOPOLD STREET, INTO CANONGATE SOUTH T	NTO BOOTH ROAD, LEFT INTO BELLAIR ON BELLAIR ROAD, AND PROCEED ALONG TO BRICKFIELD ROAD, LEFT INTO RANDLES Y (N3), EASTBOUND, ALONG THE N3, LEFT CH ROAD, RIGHT INTO MARKET STREET,
ALTERNATIVE RIGHT INTO BOTANIC GARDENS ROAD, LEFT INTO BEREA R WEST STREET, LEFT INTO FIELD STREET, LEFT INTO QUEEN TO THE END POINT ON VICTORIA STREET OPPOSITE SOLDI 4.2 OR 4.4	N STREET, RIGHT INTO VICTORIA STREET
RETURN FROM VICTORIA STREET TAXI STOP TO STARTING POINT: R MANORS. FROM PICK UP POINT ON VICTORIA STREET, RIGHT INTO QU	· · · ·
STREET, LEFT INTO LEOPOLD STREET, INTO CANONGATE F WESTBOUND, LEFT INTO AN OFF-RAMP TO BRICKFIELD RO/ JAN SMUTS HIGHWAY, LEFT INTO BELLAIR ROAD, RIGHT INT ROAD, ALONG DUNBAR ROAD AND PROCEED TO RANK NO:	ROAD INTO THE WESTERN FREEWAY (N3), AD, LEFT INTO BRICKFIELD, RIGHT INTO TO WIGGINS ROAD, LEFT INTO DUNBAR
INTO GALE STREET, RIGHT INTO MOORE ROAD, LEFT INTO AVENUE, LEFT INTO CANONGATE ROAD AND PROCEED TO RETURN AS PER 4.2	
FROM CANONGATE SOUTH TAXI RANK, INTO CANONGATE F WESTBOUND, LEFT INTO CANONGATE ROAD, INTO AN OFF- JAN SMUTS HIGHWAY, LEFT INTO BELLAIR ROAD PROCEED RIDGE VIEW ROAD, LEFT INTO SUNDERLAND ROAD, LEFT IN UMKUBAAN DRIVE, RIGHT INTO RIDGE VIEW ROAD, ACROSS PROCEED TO RANK NO: 70 ON DUNBAR ROAD.	RAMP TO BRICKFIELD ROAD, RIGHT INTO LEFT INTO BOOTH ROAD, LEFT INTO NTO UMKUBAAN DRIVE, RETURN ALONG
12.4 FROM RANK NO.70 (DUNBAR ROAD) CATO MANOR TO DURI FROM RANK NO.70 (DUNBAR ROAD) CATO MANOR TO DURI FROM RANK NO.70 ON DUNBAR ROAD, ALONG DUNBAR ROAD BELLAIR ROAD, RIGHT INTO JAN SMUTS HIGHWAY, LEFT INT ROAD, LEFT INTO AN ON-RAMP TO THE WESTERN FREEWA LEFT INTO AN OFF-RAMP TO BEREA ROAD NORTH, ALONG I ROAD, RIGHT INTO MARKET ROAD, RIGHT INTO LEOPOLD S PROCEED TO THE END POINT AT CANONGATE SOUTH TAXI CANONGATE ROAD SOUTH TAXI RANK (DURBAN) TO START CATO MANOR. INTO CANONGATE ROAD, INTO WESTERN FR OFF-RAMP TO BRICKFIELD ROAD, LEFT INTO BRICKFIELD ROAD LEFT INTO BELLAIR ROAD, RIGHT INTO WIGGINS ROAD, LEF ROAD AND PROCEED TO RANK NO:70 (DUNBAR ROAD VICTORIA STREET, RIGHT INTO QUEEN STREET, RIGHT INTO STREET, INTO CANONGATE ROAD, ILFT INTO BRICKFIELD RO DFF-RAMP TO BRICKFIELD ROAD, ILFT INTO BRICKFIELD RO VICTORIA STREET, RIGHT INTO QUEEN STREET, RIGHT INTO STREET, INTO CANONGATE ROAD, ILFT INTO BRICKFIELD RO DFF-RAMP TO BRICKFIELD ROAD, LEFT INTO BRICKFIELD RO DFF-RAMP TO BRICKFIELD ROAD, RIGHT INTO WIGGINS ROAD, LEF	AD, RIGHT INTO WIGGINS ROAD, LEFT INTO TO BRICKFIELD ROAD, LEFT INTO RANDLES Y, (N3), EASTBOUND, (N3), ALONG THE N3, BEREA ROAD NORTH, INTO OLD DUTCH TREET, INTO CANONGATE ROAD AND RANK. RETURN JOURNEY - FROM ING POINT: RANK NO:70 (DURBAR ROAD) REEWAY (N3), WESTBOUND, LEFT INTO AN OAD, RIGHT INTO JAN SMUTS HIGHWAY, FT INTO DUNBAR ROAD, ALONG DUNBAR ETURN JOURNEY - FROM VICTORIA STREET AD) CATO MANOR.FROM PICK UP POINT ON O RUSSEL STREET, LEFT INTO LEOPOLD EEWAY (N3) WESTBOUND, LEFT INTO AN OAD, RIGHT INTO JAN SMUTS HIGHWAY,

		transport Department: Transport Province of KwaZulu-Natal		GAZETTE LGKZNG23-2017-SEP REGION: ALL
1)	Application	Number: APP0092180	2)	Gazette Number: LGKZNG23-2017-SEP
3)	ID NO. 6007	R GOVENDER 075216084 : NOT AVAILABLE	4)	Applicant Address: 9 RAGLEN PLACE LENHAM PHOENIX
				4068
5)		ence Holder: NOT APPLICABLE APPLICABLE	6)	Existing Licence Holder Address: NOT APPLICABLE
7)	Type of app	lication: NEW OPERATING LICENCE	8)	Operating Licence Number: NOTAVAILABLE
9)	Vehicle Type	: METERED TAXI	10)	1 X 0-8 (SEATED) + 0 (STANDING)
11)	Region: DU	RBAN CENTRAL		
12.1	FROM EF		THCROFT	TO POINTS WITHIN 50 KILOMETER RADIUS

1)		transport Department: Transport Province of KwaZulu-Natal	2)	GAZETTE LGKZNG23-2017-SEP REGION: ALL Gazette Number: LGKZNG23-2017-SEP
		Number: APP0092190	2)	
3)	Applicant: C ID NO. 74082 Association:		4)	Applicant Address: 108 CLAYTON ROAD DURBAN KWAZULU NATAL 4091
5)	Existing Lice ID NO. NOT A	nce Holder: NOT APPLICABLE APPLICABLE	6)	Existing Licence Holder Address: NOT APPLICABLE
7)	Type of appli	cation: NEW OPERATING LICENCE	8)	Operating Licence Number: NOTAVAILABLE
9)	Vehicle Type	: MINIBUS TAXI	10)	1 X 9-16 (SEATED) + 0 (STANDING)
11)	Region: DUR	BAN CENTRAL		
12.1	DURBAN TO SYDENHAM AND RETURN.FROM APPROVED TAXI RANK 53A ON SOLDIERS WAY, ALONG SOLDIERS WAY, RIGHT INTO PINE STREET, RIGHT INTO RUSSEL STREET, LEFT INTO LEOPOLD STREET, INTO MARKET ROAD, RIGHT INTO SMITH STREET, RIGHT INTO WARWICK AVENUE, LEFT INTO CONNONGATE ROAD, INTO WESTERN FREEWAY (N3), WESTBOUND, ALONG N3, LEFT INTO BRICKFIELD ROAD OFF-RAMP, INTO GARTH ROAD, ALONG GARTH ROAD PASSING JESUS DOME CHRISTIAN CENTRE, TURNING RIGHT INTO WATERFALL ROAD, PROCEED STRAIGHT INTO RANDLES ROAD, TURNING RIGHT INTO STANLEY COPLEY DRIVE, TURNING LEFT INTO ALPINE ROAD, PROCEED ALONG ALPINE INTO INTERSITE AVENUE,THEN LEFT INTO ILALA ROAD, INTO SUPPLY ROAD LEFT INTO ELECTRON ROAD, INTO ROYAL PALM, RIGHT INTO INTERSITE AVENUE, INTO ALPINE ROAD PROCEED ALONG ALPINE TURNING RIGHT INTO STANLEY COPLEY DRIVE, TO THE END POINT ON STANLEY COPLEY DRIVE, NOT HE STARTING POINT ON STANLEY COPLEY DRIVE, OUTSIDE KING GEORGE HOSPITAL'S MAIN GATE, FROM THE STARTING POINT ON STANLEY COPLEY DRIVE, OUTSIDE KING GEORGE HOSPITAL, PROCEED STRAIGHT INTO RIPPON ROAD, TURN LEFT INTO ABREY ROAD, INTO SPARKS ROAD, TURNING RIGHT INTO RANDLES ROAD, LEFT ALONG RANDLES ROAD INTO WESTERN FREEWAY (N3), EASTBOUND, ALONG THE N3, INTO OLD DUTCH ROAD INTO ALICE STREET, RIGHT INTO GREY STREET, TURNING LEFT INTO SOLDIERS WAY AND PROCEED TO THE END POINT ON SOLDIERS WAY, RANK 53A. NB: PASSENGERS TO BE PICKED UP AND DROPPED OFF AT THE TAXI STOPS PROVIDED AND AUTHORISED BY THE MUNICIPALITY. RESTRICTED FROM PROSENGERS ALONG THE INNER CIRCLE ROUTE.			
12.2	FROM DURBAN TO SYDENHAM AND RETURN. FROM APPROVED TAXI RANK 53A ON SOLDIERS WAY, ALONG SOLDIERS WAY, RIGHT INTO PINE STREET, RIGHT INTO RUSSEL STREET, LEFT INTO LEOPOLE STREET, INTO MARKET ROAD, RIGHT INTO SMITH STREET, RIGHT INTO WARWICK AVENUE, LEFT INTO CONNONGATE ROAD, INTO WESTERN FREEWAY (N3), WESTBOUND, ALONG N3, LEFT INTO AN OFF- RAMP TO BRICKFIELD ROAD, ALONG BRICKFIELD ROAD INTO ALPINE ROAD, (OUTBOUND JOURNEY: TURN LEFT STANLEY COPLEY DRIVE AND PROCEED TO RANK OUTSIDE KING GEORGE V HOSPITAL, INBOUND JOURNEY: FROM RANK OUTSIDE KING GEORGE V HOSPITAL ALONG STANLEY COPLEY DRIVE, TURN RIGHT INTO BRICKFIELD), TURNING RIGHT INTO RANDLES ROAD, LEFT INTO AN OFF- RAMP TO THE WESTERN FREEWAY (N3), EASTBOUND, ALONG THE N3 INTO OLD DUTCH ROAD INTO ALICE STREET, TURNING RIGHT INTO SOLDIERS WAY AND PROCEED TO THE END POINT ON SOLDIERS WAY, RANK 53A.ALTERNATIVELY: PROCEED WITH ALPINE ROAD, TURN LEFT INTO FOXGLOVE PLACE, LEFT INTO MUSCARI ROAD, LEFT INTO NERINA ROAD AND RIGHT INTO STANLEY COPLEY DRIVE TO THE RANK OUTSIDE KING GEORGE V HOSPITAL AND RETURN. NB: PASSENGERS TO BE PICKED UP AND DROPPED OFF AT THE TAXI STOPS PROVIDED AND AUTHORISED BY THE MUNICIPALITY. RESTRICTED FROM PICKING UP PASSENGERS ALONG THE INNER CIRCLE ROUTE.			



Department: Transport **Province of KwaZulu-Natal** GAZETTE LGKZNG23-2017-SEP REGION: ALL

12.3 FROM DURBAN TO SYDENHAM AND RETURN.

FROM TAXI RANK 53A ON SOLDIERS WAY, ALONG SOLDIERS WAY, RIGHT INTO PINE STREET, RIGHT INTO RUSSELL STREET, LEFT INTO LEOPOLD STREET, INTO MARKET ROAD, RIGHT INTO SMITH STREET, RIGHT INTO WARWICK AVENUE, LEFT INTO CANONGATE ROAD, INTO THE WESTERN FREEWAY (N3), WESTBOUND, ALONG N3, LEFT INTO AN OFF-RAMP TO BRICKFIELD ROAD, ALONG BRICKFIELD ROAD, INTO ALPINE ROAD, LEFT INTO FOXGLOVE PLACE, TURNING AROUND GOING UP DAHLIA ROAD, TURNING RIGHT INTO MUSCARI ROAD, LEFT INTO NERINA ROAD, LEFT INTO STANLEY COPLEY DRIVE, LEFT INTO LUPIN ROAD AROUND THE TRAFFIC CIRCLE, INTO TULIP ROAD, AROUND THE CIRCLE INTO CROCUS ROAD, INTO DAHLIA ROAD, TURNING RIGHT INTO LARKSPUR ROAD, THEN TURNING LEFT INTO ALPINE ROAD, PROCEED ALONG ALPINE ROAD INTO INTERSITE AVENUE, THEN LEFT INTO ILALA ROAD, INTO SUPPLY ROAD, LEFT INTO ELECTRON ROAD, INTO ROYAL PALM, RIGHT INTO INTERSITE AVENUE, INTO ALPINE ROAD PROCEED INTO BRICKFIELD ROAD, TURNING RIGHT INTO RANDLES ROAD, LEFT INTO AN OFF-RAMP TO THE WESTERN FREEWAY (N3), EASTBOUND, ALONG THE N3, TURNING RIGHT INTO BROAD STREET, THEN LEFT INTO WEST STREET, LEFT INTO ALWAL STREET, LEFT INTO ORDINANCE ROAD, LEFT INTO SOLDIERS WAY AND PROCEED TO THE END POINT ON SOLDIERS WAY, 53A. NB: PASSENGERS TO BE PICKED UP AND DROPPED OFF AT THE TAXI STOPS PROVIDED AND AUTHORISED BY THE MUNICIPALITY. RESTRICTED FROM PICKING UP PASSENGERS ALONG THE INNER CIRCLE ROUTE. DURBAN TO SYDENHAM AND RETURN FROM APPROVED TAXI RANK 53A ON SOLDIERS WAY, ALONG 12.4 SOLDIERS WAY, RIGHT INTO PINE STREET, RIGHT INTO RUSSEL STREET, LEFT INTO LEOPOLD STREET, INTO MARKET REOAD, RIGHT INTO SMITH STREET, RIGHT INTO WARWICK AVENUE, LEFT INTO CANNONGATE ROAD, INTO THE WESTERN FREEWAY (N3), WESTBOUND, ALONG N3, LEFT INTO BRICKFIELD ROAD OFF-RAMP. INTO GARTH ROAD, ALONG GARTH ROAD PASSING JESUS DOME CHRISTIAN CENTRE, TURNING RIGHT INTO WATERFALL ROAD, PROCEED STRAIGHT INTO RANDLES ROAD, TURNING RIGHT INTO STANLEY COPLEY DRIVE, TURNING LEFT INTO ALPINE ROAD PROCEED ALONG ALPINE INTO ONTERSITE AVENUE, THEN LEFT INTO ILALA ROAD, INTO SUPPLY ROAD LEFT INTO ELECTRON ROAD, INTO ROYAL PALM, RIGHT INTO INTERSITE AVENUE, INTO ALPINE ROAD PROCEED ALONG ALPINE TURNING RIGHT INTO STANLEY COPELY DRIVE, TO THE RANK ON STANLEY COPLEY DRIVE, NEAR KING GEORGE HOSPITAL 'S MAIN GATE FROM THE RANK ON STANLEY COPLEY DRIVE, OUTSIDE KING GEORGE HOSPITAL, PROCEED STRAIGHT INTO RIPPON ROAD, TURN LEFT INTO ABREY ROAD, INTO SPARKS ROAD, TURNING RIGHT INTO RANDLES ROAD, LEFT ALONG RANDLES INTO WESTERN FREEWAY (N3), EASTBOUND, ALONG THE N3 INTO OLD DUTCH ROAD INTO ALICE STREET, RIGHT INTO GREY STREET, TURNING LEFT INTO COMMERCIAL ROAD LEFT INTO FIELD STREET, RIGHT INTO PRINCE EDWARD STREET, RIGHT INTO SOLDIERS WAY AND PROCEED TO RANK 53A ON SOLDIERS WAYNB: PASSENGERS TO BE PICKED UP AND DROPPED OFF AT THE TAXI STOPS PROVIDED AND AUTHORISED BY THE MUNICIPALITY.RESTRICTED FROM PICKING UP PASSENGERS ALONG THE INNER CIRCLE ROUTE 12.5 DURBAN TO SYDENHAM AND RETURN FROM APPROVED TAXI RANK 53A ON SOLDIERS WAY, ALONG SOLDIERS WAY, RIGHT INTO PINE STREET, RIGHT INTO RUSSELL STREET, LEFT INTO LEOPOLD STREET, INTO MARKET ROAD, RIGHT INTO SMITH STREET, RIGHT INTO WARWICK AVENUE, LEFT INTO CANONGATE ROAD, INTO THE WESTERN FREEWAY (N3), WESTBOUND, ALONG N3, LEFT INTO AN OFF-RAMP TO BRICKFIELD ROAD, ALONG BRICKFIELD ROAD INTO ALPINE ROAD, LEFT INTO FOXGLOVE PLACE, PLACE, TURNING AROUND GOING UP DAHLIA ROAD, TURNING RIGHT INTO MUSCARI ROAD, LEFT INTO NERINA ROAD, LEFT INTO STANLEY COPELY DRIVE, LEFT INTO LUPIN ROAD AROUND THE TRAFFIC CIRCLE, INTO TULIP ROAD, AROUND THE CIRCLE INTO CROCUS ROAD, INTO DAHLIA ROAD, TURNING RIGHT INTO LARKSPUR ROAD, THEN TURNING LEFT INTO ALPINE ROAD, PROCEED ALONG ALPINE INTO ALPINE INTO INTERSITE AVENUE, THEN LEFT INTO ILALA ROAD, INTO SUPPLY ROAD LEFT INTO ELECTRON ROAD, INTO ROYAL PALM, RIGHT INTO INTERSITE AVENUE, INTO ALPINE ROAD PROCEED ALONG ALPINE TURNING RIGHT INTO BRICKFIELD ROAD, TURNING RIGHT INTO RANDLES ROAD, LEFT INTO AN ON-RAMP TO THE WESTERN FREEWAY (N3), EASTBOUND, ALONG THE N3, TURNING RIGHT INTO BROAD STREET, THEN LEFT INTO WEST STREET, LEFT INTO ALIWAL STREET, LEFT INTO ORDNANCE ROAD, LEFT INTO SOLDIERS WAY AND PROCEED TO RANK 53A ON SOLDIERS WAY. NB: PASSENGERS TO BE PICKED UP AND DROPPED OFF AT THE TAXI STOPS PROVIDED AND AUTHORISED BY THE MUNICIPALITY. RESTRICTED FROM PICKING UP PASSENGERS ALONG THE INNER CIRCLE ROUTE. THEATRE LANE), DIRECT AND RETURN.

	transport Department: Transport Province of KwaZulu-Natal	GAZETTE LGKZNG23-2017-SEP REGION: ALL
12.6	ROUTE UP TO INTERSITE AVENUE INTO APINE ALONG QUAARY ROAD EAST LEFT INTO APINE BRICKFIELD ROAD TURNING RIGHT INTO RAND FREEWAY (N3) AND PROCEED ALONG THE DES FROM APPROVED TAXI RANK 53A ON SOLDIER	IG SOLDIERS WAY PROCEED ALONG THE DESCRIBED ROAD LEFT INTO QUARRY ROAD EAST AND RETURN ROAD, LEFT INTO CRESCENT STREET LEFT INTO LES ROAD, LEFT INTO AN ON RAMP INTO WESTERN SCRIBED ROUTE(S) TO SOLDIER SWAY TAXI RANK 53A. S WAY RIGHT INTO PINE STREET PROCEED ALONG OPLEY DRIVE AND PROCEED TURNING RIGHT INTO ED UP TO SOLDIERS WAY TAXI RANK 53A.
12.7	RIGHT INTO LOCKSLEY DRIVE RIGHT INTO JAN	LONG STANLEY COPLEY DRIVE INTO RIPPON ROAD SMUTS HIGHWAY LEFT INTO ESSEX TERRACE RIGHT
	INTO VARSITY DRIVE INTO MOTTRAMDALE RO, OUTWARD JOURNEY: FROM WESTWOOD MALL INTO MOTTRAMDALE SMUTSHIGHWAY,LEFT INTO LOCKSLEY DRIVE, (SYDENHAM).	

		transport Department: Transport Province of KwaZulu-Natal		GAZETTE LGKZNG23-2017-SEP REGION: ALL		
	anne Sur					
1)	Application I	Number: APP0092196	2)	Gazette Number: LGKZNG23-2017-SEP		
3)	Applicant: M ID NO. 75040 Association:		4)	Applicant Address: 2246 OLD DUNBAR ROAD MAYVILLE KWAZULU NATAL 4091		
5)	Existing Lice ID NO. NOT /	ence Holder: NOT APPLICABLE APPLICABLE	6)	Existing Licence Holder Address: NOT APPLICABLE		
7)	Type of appl	ication: NEW OPERATING LICENCE	8)	Operating Licence Number: NOTAVAILABLE		
9)	Vehicle Type	: MINIBUS TAXI	10)	1 X 9-16 (SEATED) + 0 (STANDING)		
11)	Region: DUF	RBAN CENTRAL				
12.1	INWARD TAXI STO		ROAD)	CATO MANOR TO DURBAN (VICTORIA STREET		
	FROM RANK NO.70 ON DURBAR ROAD, ALONG DUNBAR ROAD, RIGHT INTO WIGGINS ROAD, LEFT INTO BELLAIR ROAD, RIGHT INTO JAN SMUTS HIGHWAY, LEFT INTO BRICKFIELD ROAD, LEFT INTO RANDLES ROAD, LEFT INTO AN ONRAMP TO THE WESTERN FREEWAY (N3), EASTBOUND, ALONG THE N3, LEFT INTO AN OFF-RAMP T BEREA ROAD NORTH, RIGHT INTO BOTANIC GARDENS ROAD, LEFT INTO BEREA ROAD SOUTH, INTO BEREA ROAD, INTO WEST STREET LEFT INTO FIELD STREET LEFT INTO QUEENS STREET RIGHT INTO VICTORIA STREET TO THE END OF POINT ON VICTORIA STREET OPPOSITE SOLDIERS 'WAY BUS RANK.					
	FROM RA FRANCOI GALE STI LEFT INT WEST ST TO THE E	REET, RIGHT INTO MOORE ROAD, LEFT IN O CANONGATE ROAD AND PROCEED TO (REET}] - LEFT INTO FIELD STREET, LEFT II END POINT ON VICTORIA STREET OPPOSI	TINTO TO W/ CANOI NTO C TE SO	BEREA ROAD INTO WEST STREET OR INTO ARWICK AVENUE {ALONG WARWICK AVENUE, NGATE SOUTH TAXI RANK} OR {RIGHT INTO QUEEN STREET, RIGHT INTO VICTORIA STREET LDIERS WAY BUS RANK.		
	RESTRIC	TED FROM PICKING UP ALONG BEREA RC	AD SO	OUTH AND WEST STREET		

		transport Department: Transport Province of KwaZulu-Natal	GAZETTE LGKZNG23-2017-SEP REGION: ALL
12.2	ENSIMBI	NI (PUTNEY PLACE) TO DURBAN (VICTORIA STREET TAXI STOP).	
	PLACE/ST DUNBAR HIGHWAY WESTERN NORTH, F INTO WES	E STARTING POINT AT THE INTERSECTION OF NUBIAN AVENUE AND TAFFORD CRESCENT, ALONG NUBIAN AVENUE, LEFT INTO BOROUGH ROAD, RIGHT INTO WIGGINS ROAD, LEFT INTO BELLAIR ROAD, RIGH Y LEFT INTO BRICKFIELD ROAD, LEFT INTO RANDLES ROAD, LEFT INTO N FREEWAY (N3)EASTBOUND, ALONG THE N3, LEFT INTO AN OFF-RA RIGHT INTO BOTANIC GARDENS ROAD, LEFT INTO BEREA ROAD SOU ST STREET, LEFT INTO FIELD STREET, LEFT INTO QUEENS STREET, I TO THE END POINT OF VICTORIA STREET OPPOSITE SOLDIER'S WAY	H ROAD, LEFT INTO T INTO JAN SMUTS TO AN ON-RAMP TO THE MP TO BEREA ROAD TH, INTO BEREA ROAD RIGHT INTO VICTORIA
	ALTERNA	ATIVE	
	PLACE/ST DUNBAR INTO BER WARWICH CANONG/ QUEEN S SOLDIER' (CANONG AVENUE / ROAD, LE WESTERM NORTH, II	IE STARTING POINT AT THE INTERSECTION OF NUBIAN AVENUE AND TAFFORD CRESCENT, ALONG NUBIAN AVENUE, RIGHT INTO BOROUC ROAD, LEFT INTO BOOTH ROAD, INTO FRANCOIS ROAD, LEFT INTO I EA ROAD INTO WEST STREET OR INTO GALE STREET, RIGHT INTO N & AVENUE {ALONG WARWICK AVENUE, LEFT INTO CANONGATE ROAD ATE SOUTH TAXI RANK} OR RIGHT INTO WEST STREET} LEFT INTO F TREET, RIGHT INTO VICTORIA STREET TO THE END POINT ON VICTO S WAY BUS RANK. INWARD JOURNEY - FROM ENSIMBINI (PUTNEY P FATE SOUTH TAXI RANK)FROM THE STARTING POINT AT THE INTERS AND PUTNEY PLACE/STAFFORD CRESCENT, ALONG NUBIAN AVENU IFT INTO DUNBAR ROAD, RIGHT INTO WIGGINS ROAD, LEFT INTO AN N FREEWAY(N3), EASTBOUND, ALONG THE N3, LEFT INTO AN OFF-RA NTO OLD DUTCH ROAD, RIGHT INTO MARKET ROAD, RIGHT INTO LEC ATE ROAD AND PROCEED TO THE END POINT AT CANONGATE ROAD	SH ROAD, RIGHT INTO JMBILO ROAD (RIGHT IOORE ROAD, LEFT INTO D AND PROCEED TO IELD STREET, LEFT INTO ORIA STREET OPPOSITE LACE) TO DURBAN ECTION OF NUBIAN E, LEFT INTO BOROUGH ON-RAMP TO THE JMP TO BEREA ROAD OPOLD STREET, INTO
	RESTRIC	TED FROM PICKING UP ALONG BEREA ROAD SOUTH AND WEST STR	EET.
	RETURN		
	ROAD, IN ROAD, LE RIGHT IN NUBIAN A PUTNEY F	NONGATE SOUTH TAXI RANK (DURBAN) TO: ENSIMBINI (PUTNEY PL. TO THE WESTERN FREEWAY, (N3), WESTBOUND LEFT INTO AN OFF- FT INTO BRICKFIELD ROAD, RIGHT INTO JAN SMUTS HIGHWAY, LEFT TO WIGGINS ROAD, LEFT INTO DUNBAR ROAD, RIGHT INTO BOROUG VENUE AND PROCEED TO THE END POINT AT THE INTERSECTION O PLACE AND STAFFORD CRESCENT. JOURNEY - FROM VICTORIA STREET TAXI STOP TO STARTING POINT	RAMP TO BRICKFIELD INTO BELLAIR ROAD, H ROAD, RIGHT INTO F NUBIAN AVENUE AND

VIEV UMH ROA BEL ROA INTO RIG ALT RIG VES TO 4.2 0 4.2 0 RET FRC	transport Department: Transport Province of KwaZulu-Natal OM RANK NO.70 DUNBAR ROAD, ALONG DUNBAR ROAD, CROSS OV W ROAD, LEFT INTO SUNDERLAND ROAD, LEFT INTO UMKUBAAN D KUBAAN DRIVE, RIGHT INTO RIDGE VIEW ROAD, RIGHT INTO BOOT YAD, AND PROCEED ALONG BELLAIR ROAD TO THE RANK ON BELLA LLAIR ROAD, RIGHT INTO JAN SMUTS HIGHWAY, LEFT INTO BRICKF YAD, LEFT INTO AN ON-RAMP TO THE WESTERN FREEWAY (N3), EAS YO AN OFF-RAMP TO BEREA ROAD NORTH INTO OLD DUTCH ROAD, GHT INTO LEOPOLD STREET, INTO CANONGATE SOUTH TAXI RANK. TERNATIVE GHT INTO BOTANIC GARDENS ROAD, LEFT INTO BEREA ROAD SOUT ST STREET, LEFT INTO FIELD STREET, LEFT INTO QUEEN STREET, THE END POINT ON VICTORIA STREET OPPOSITE SOLDIERS WAY E OR 4.4 TURN OM VICTORIA STREET TAXI STOP TO STARTING POINT: RANK NO: 7 NORS. OM PICK UP POINT ON VICTORIA STREET, RIGHT INTO QUEEN STREET	RIVE, RETURN ALONG H ROAD, LEFT INTO BELLAIR IR ROAD, AND PROCEED ALONG IELD ROAD, LEFT INTO RANDLES STBOUND, ALONG THE N3, LEFT RIGHT INTO MARKET STREET, TH, INTO BEREA ROAD, INTO RIGHT INTO VICTORIA STREET BUS RANK AND RETURN AS PER
VIEV UMH ROA BEL ROA INTO RIG ALT RIG VES TO 4.2 0 4.2 0 RET FRC	Transport Province of KwaZulu-Natal OM RANK NO.70 DUNBAR ROAD, ALONG DUNBAR ROAD, CROSS OV W ROAD, LEFT INTO SUNDERLAND ROAD, LEFT INTO UMKUBAAN D IKUBAAN DRIVE, RIGHT INTO RIDGE VIEW ROAD, RIGHT INTO BOOT AD, AND PROCEED ALONG BELLAIR ROAD TO THE RANK ON BELLA LLAIR ROAD, RIGHT INTO JAN SMUTS HIGHWAY, LEFT INTO BRICKF VAD, LEFT INTO AN ON-RAMP TO THE WESTERN FREEWAY (N3), EAS TO AN OFF-RAMP TO BEREA ROAD NORTH INTO OLD DUTCH ROAD, GHT INTO LEOPOLD STREET, INTO CANONGATE SOUTH TAXI RANK. TERNATIVE GHT INTO BOTANIC GARDENS ROAD, LEFT INTO BEREA ROAD SOUT ST STREET, LEFT INTO FIELD STREET, LEFT INTO QUEEN STREET, THE END POINT ON VICTORIA STREET OPPOSITE SOLDIERS WAY E OR 4.4 TURN OM VICTORIA STREET TAXI STOP TO STARTING POINT: RANK NO: 7 NORS.	REGION: ALL YER BOOTH ROAD, INTO RIDGE PRIVE, RETURN ALONG H ROAD, LEFT INTO BELLAIR IR ROAD, AND PROCEED ALONG IELD ROAD, LEFT INTO RANDLES STBOUND, ALONG THE N3, LEFT RIGHT INTO MARKET STREET, TH, INTO BEREA ROAD, INTO RIGHT INTO VICTORIA STREET BUS RANK AND RETURN AS PER
VIEV UMH ROA BEL ROA INTO RIG ALT RIG VES TO 4.20 RET FRC MAN FRC	EW ROAD, LEFT INTO SUNDERLAND ROAD, LEFT INTO UMKUBAAN D IKUBAAN DRIVE, RIGHT INTO RIDGE VIEW ROAD, RIGHT INTO BOOT IAD, AND PROCEED ALONG BELLAIR ROAD TO THE RANK ON BELLA LLAIR ROAD, RIGHT INTO JAN SMUTS HIGHWAY, LEFT INTO BRICKF IAD, LEFT INTO AN ON-RAMP TO THE WESTERN FREEWAY (N3), EAS TO AN OFF-RAMP TO BEREA ROAD NORTH INTO OLD DUTCH ROAD, GHT INTO LEOPOLD STREET, INTO CANONGATE SOUTH TAXI RANK. TERNATIVE GHT INTO BOTANIC GARDENS ROAD, LEFT INTO BEREA ROAD SOUT EST STREET, LEFT INTO FIELD STREET, LEFT INTO QUEEN STREET, THE END POINT ON VICTORIA STREET OPPOSITE SOLDIERS WAY E OR 4.4 TURN OM VICTORIA STREET TAXI STOP TO STARTING POINT: RANK NO: 7 NORS.	RIVE, RETURN ALONG H ROAD, LEFT INTO BELLAIR IR ROAD, AND PROCEED ALONG IELD ROAD, LEFT INTO RANDLES STBOUND, ALONG THE N3, LEFT RIGHT INTO MARKET STREET, TH, INTO BEREA ROAD, INTO RIGHT INTO VICTORIA STREET BUS RANK AND RETURN AS PER
RIG WES TO 4.2 0 RET FRC MAN FRC	GHT INTO BOTANIC GARDENS ROAD, LEFT INTO BEREA ROAD SOUT EST STREET, LEFT INTO FIELD STREET, LEFT INTO QUEEN STREET, THE END POINT ON VICTORIA STREET OPPOSITE SOLDIERS WAY E OR 4.4 TURN OM VICTORIA STREET TAXI STOP TO STARTING POINT: RANK NO: 7 NORS.	RÍGHT INTO VICTORIA STREET BUS RANK AND RETURN AS PER
FRC MAN FRC	OM VICTORIA STREET TAXI STOP TO STARTING POINT: RANK NO: 7 NORS.	0 (DUNBAR ROAD) CATO
FRC		
JAN	REET, LEFT INTO LEOPOLD STREET, INTO CANONGATE ROAD INTO STBOUND, LEFT INTO AN OFF-RAMP TO BRICKFIELD ROAD, LEFT IN N SMUTS HIGHWAY, LEFT INTO BELLAIR ROAD, RIGHT INTO WIGGIN AD, ALONG DUNBAR ROAD AND PROCEED TO RANK NO: 70 DUNBA	THE WESTERN FREEWAY (N3), NTO BRICKFIELD, RIGHT INTO IS ROAD, LEFT INTO DUNBAR
AVE	O GALE STREET, RIGHT INTO MOORE ROAD, LEFT INTO WARWICK ENUE, LEFT INTO CANONGATE ROAD AND PROCEED TO CANONGA TURN AS PER 4.2	
JAN RID UM	OM CANONGATE SOUTH TAXI RANK, INTO CANONGATE ROAD, INTO ESTBOUND, LEFT INTO CANONGATE ROAD, INTO AN OFF-RAMP TO B N SMUTS HIGHWAY, LEFT INTO BELLAIR ROAD PROCEED LEFT INTO DGE VIEW ROAD, LEFT INTO SUNDERLAND ROAD, LEFT INTO UMKUI IKUBAAN DRIVE, RIGHT INTO RIDGE VIEW ROAD, ACROSS BOOTH R OCEED TO RANK NO: 70 ON DUNBAR ROAD.	BRICKFIELD ROAD, RIGHT INTO D BOOTH ROAD, LEFT INTO BAAN DRIVE, RETURN ALONG
12.4	00000	
FRC BEL ROA LEF ROA PRC CAN CAT OFF ROA TAX VIC STR OFF	COM RANK NO.70 (DUNBAR ROAD) CATO MANOR TO DURBAN (CANC OM RANK NO.70 ON DUNBAR ROAD, ALONG DUNBAR ROAD, RIGHT LLAIR ROAD, RIGHT INTO JAN SMUTS HIGHWAY, LEFT INTO BRICKF AD, LEFT INTO AN ON-RAMP TO THE WESTERN FREEWAY, (N3), EAS FT INTO AN OFF-RAMP TO BEREA ROAD NORTH, ALONG BEREA ROA AD, RIGHT INTO MARKET ROAD, RIGHT INTO LEOPOLD STREET, INT OCEED TO THE END POINT AT CANONGATE SOUTH TAXI RANK. RET NONGATE ROAD SOUTH TAXI RANK (DURBAN) TO STARTING POINT TO MANOR. INTO CANONGATE ROAD, INTO WESTERN FREEWAY (N F-RAMP TO BRICKFIELD ROAD, LEFT INTO BRICKFIELD ROAD, RIGH FT INTO BELLAIR ROAD, RIGHT INTO WIGGINS ROAD, LEFT INTO DU AD AND PROCEED TO RANK NO:70 (DUNBAR ROAD) CATO M CTORIA STREET, RIGHT INTO QUEEN STREET, RIGHT INTO RUSSEL REET, INTO CANONGATE ROAD, LEFT INTO BRICKFIELD ROAD, RIGH FTAMP TO BRICKFIELD ROAD, LEFT INTO BRICKFIELD ROAD, RIGH CTORIA STREET, RIGHT INTO QUEEN STREET, RIGHT INTO RUSSEL REET, INTO CANONGATE ROAD, LEFT INTO BRICKFIELD ROAD, RIGH FT INTO BRICKFIELD ROAD, LEFT INTO BRICKFIELD ROAD, RIGH FT INTO BRICKFIELD ROAD, RIGHT INTO THE WESTERN FREEWAY (N STORIA STREET, RIGHT INTO QUEEN STREET, RIGHT INTO RUSSEL REET, INTO CANONGATE ROAD, LEFT INTO BRICKFIELD ROAD, RIGH FT INTO BRICKFIELD ROAD, RIGHT INTO WIGGINS ROAD, LEFT INTO DU STORIA STREET, RIGHT INTO QUEEN STREET, RIGHT INTO RUSSEL REET, INTO CANONGATE ROAD, LEFT INTO BRICKFIELD ROAD, RIGH FT INTO BRICKFIELD ROAD, RIGHT INTO WIGGINS ROAD, LEFT INTO DU	INTO WIGGINS ROAD, LEFT INTO IELD ROAD, LEFT INTO RANDLES STBOUND, (N3), ALONG THE N3, AD NORTH, INTO OLD DUTCH FO CANONGATE ROAD AND TURN JOURNEY - FROM TURN JOURNEY - FROM 3), WESTBOUND, LEFT INTO AN T INTO JAN SMUTS HIGHWAY, NBAR ROAD, ALONG DUNBAR JRNEY - FROM VICTORIA STREET MANOR.FROM PICK UP POINT ON STREET, LEFT INTO LEOPOLD D) WESTBOUND, LEFT INTO AN T INTO JAN SMUTS HIGHWAY,

			transport Department: Transport Province of KwaZulu-Natal		GAZETTE LGKZNG23-2017-SEP REGION: ALL
1)	Ар	plication N	Number: APP0092202	2)	Gazette Number: LGKZNG23-2017-SEP
3)	ΙD	NO. 53082	D MHLONGO 60670080 DURBAN-VERULAM TAXI ASSOCIATION	4)	Applicant Address: 68 KINGKLIP AVENUE NEWLANDS EAST KWAZULU NATAL 4037
5)	5) Existing Licence Holder: M MHLONGO ID NO. 3901016094084			6)	Existing Licence Holder Address: 29 ELSIE ROAD SHERWOOD DURBAN KWA-ZULU NATAL 4001
7)		pe of appl i PERATING	cation: DECEASED TRANSFER AND NEW LICENCE	8)	Operating Licence Number: LKNKZN019094
9)	Ve	hicle Type	: MINIBUS	10)	1 X 15 (SEATED) + 0 (STANDING)
11)	Re	gion: GRE	ATER NORTH		
12.1		DURBAN ROUTE 1 Durban to A. From ra Stanger Si N2, R74, la route in re B. Alternat From rank join N3 to Stanger ar Fro N3	anks 55 in Brook Street, right into Russell Stre treet becoming Northern Freeway M4 proceed eft into King George Road, left into Balcom Str verse. :ive 55 in Brook Street, right into Russell Street, le	eft into proce	nto Grey Street, right into
12.2	 ROUTE 2 A. Durban to Stanger Or Verulam (via Tongaat) From taxi rank 55 in Brook Street, right into Russell Street, right into Alice Street becoming Old Fort Road, left in Stanger Street becoming M4, left on M43 / Watson Highway, left into R102, right into Market Lane into Tongaat Taxi Rank and return to R102 and proceed to Stanger or Verulam Taxi Rank and return to Durban as per Route or 3. 				

	transport Department: Transport Province of KwaZulu-Natal	GAZETTE LGKZNG23-2017-SEP REGION: ALL
12.3	ROUTE 3	
		Prince Edward Street, left into Field Street, right into Old Fort Road, 02, right into Wick Street, left into Ireland Street Taxi Rank and
	B. Alternative Same route as set out in 3A, along M4, left on M27 / Umdloti Link Road, proceed to Ireland Street taxi Rank an return along the same route in reverse.	
		Street, right into Wick Street, left into R102 becoming M41, right into to Ordnance Road, becoming Leopold Street, left into Grey Street, 62.

		transport Department: Transport Province of KwaZulu-Natal		GAZETTE LGKZNG23-2017-SEP REGION: ALL
1)	Application N	lumber: APP0092212	2)	Gazette Number: LGKZNG23-2017-SEP
3)	Applicant: Bl ID NO. 77121 Association:		4)	Applicant Address: PO BOX 265 PIETERMARITZBURG KWAZULU NATAL 3201
5)	Existing Lice ID NO. NOT A	nce Holder: NOT APPLICABLE APPLICABLE	6)	Existing Licence Holder Address: NOT APPLICABLE
7)	Type of appli	cation: NEW OPERATING LICENCE	8)	Operating Licence Number: NOTAVAILABLE
9)	Vehicle Type	: MINIBUS TAXI	10)	1 X 9-16 (SEATED) + 0 (STANDING)
11)	Region: UMG	GUNGUNDLOVU		
12.1	RESTRIC	O PIETERMARITZBURG VIA UNIT 18, F TED FROM PICKING UP ON FORWARD TED FROM SETTING DOWN ON RETUR	LEG BETV	

1)		transport Department: Transport Province of KwaZulu-Natal Number: APP0092215	2)	GAZETTE LGKZNG23-2017-SEP REGION: ALL Gazette Number: LGKZNG23-2017-SEP	
3)	Application r Applicant: S		2) 4)	Applicant Address:	
5)	ID NO. 75102		-,	45 PROTEA ROAD ASHERVILLE, DURBAN KWA ZULU NATAL	
5)	Existing Lice ID NO. NOT A	n ce Holder: NOT APPLICABLE APPLICABLE	6)	4091 Existing Licence Holder Address: NOT APPLICABLE	
7)	Type of appli	cation: NEW OPERATING LICENCE	8)	Operating Licence Number: NOTAVAILABLE	
9)	Vehicle Type	: MINIBUS TAXI	10)	1 X 9-16 (SEATED) + 0 (STANDING)	
<u> </u>		BAN CENTRAL			
12.1	2.1 DURBAN TO SYDENHAM AND RETURN.FROM APPROVED TAXI RANK 53A ON SOLDIERS WAY, ALONG SOLDIERS WAY, RIGHT INTO PINE STREET, RIGHT INTO RUSSEL STREET, LEFT INTO LEOPOLD STREET, INTO MARKET ROAD, RIGHT INTO SMITH STREET, RIGHT INTO WARWICK AVENUE, LEFT INTO CONNONGATE ROAD, INTO WESTERN FREEWAY (N3), WESTBOUND, ALONG N3, LEFT INTO BRICKFIELD ROAD OFF-RAMP, INTO GARTH ROAD, ALONG GARTH ROAD PASSING JESUS DOME CHRISTIAN CENTRE, TURNING RIGHT INTO WATERFALL ROAD, PROCEED STRAIGHT INTO RANDLES ROAD, TURNING RIGHT INTO STANLEY COPLEY DRIVE, TURNING LEFT INTO ALPINE ROAD, PROCEED ALONG ALPINE INTO INTERSITE AVENUE, THEN LEFT INTO ILALA ROAD, INTO SUPPLY ROAD LEFT INTO ELECTRON ROAD, INTO ROYAL PALM, RIGHT INTO INTERSITE AVENUE, INTO ALPINE ROAD PROCEED ALONG ALPINE TURNING RIGHT INTO STANLEY COPLEY DRIVE, TO THE END POINT ON STANLEY COPLEY DRIVE, NEAR KING GEORGE HOSPITAL'S MAIN GATE, FROM THE STARTING POINT ON STANLEY COPLEY DRIVE, OUTSIDE KING GEORGE HOSPITAL, PROCEED STRAIGHT INTO RIPPON ROAD, TURN LEFT INTO ABREY ROAD, INTO SPARKS ROAD, TURNING RIGHT INTO RIPPON ROAD, TURN LEFT INTO ABREY ROAD, INTO SPARKS ROAD, TURNING RIGHT INTO RIPPON ROAD, INTO ALICE STREET, RIGHT INTO SPARKS ROAD, TURNING LEFT INTO COMMERCIAL ROAD, LEFT ALONG RANDLES ROAD INTO WESTERN FREEWAY (N3), EASTBOUND, ALONG THE N3, INTO OLD DUTCH ROAD INTO ALICE STREET, RIGHT INTO GREY STREET, TURNING LEFT INTO SOLDIERS WAY AND PROCEED TO THE END POINT ON SOLDIERS WAY, RANK 53A. NB: PASSENGERS TO BE PICKED UF AND DROPPED OFF AT THE TAXI STOPS PROVIDED AND AUTHORISED BY THE MUNICIPALITY.				
12.2	RESTRICTED FROM PICKING UP PASSENGERS ALONG THE INNER CIRCLE ROUTE.				



12.3

transport

Transport

GAZETTE LGKZNG23-2017-SEP

REGION: ALL

FROM DURBAN TO SYDENHAM AND RETURN.

Province of KwaZulu-Natal

FROM TAXI RANK 53A ON SOLDIERS WAY, ALONG SOLDIERS WAY, RIGHT INTO PINE STREET, RIGHT INTO RUSSELL STREET, LEFT INTO LEOPOLD STREET, INTO MARKET ROAD, RIGHT INTO SMITH STREET, RIGHT INTO WARWICK AVENUE, LEFT INTO CANONGATE ROAD, INTO THE WESTERN FREEWAY (N3), WESTBOUND, ALONG N3, LEFT INTO AN OFF-RAMP TO BRICKFIELD ROAD, ALONG BRICKFIELD ROAD, INTO ALPINE ROAD, LEFT INTO FOXGLOVE PLACE, TURNING AROUND GOING UP DAHLIA ROAD, TURNING RIGHT INTO MUSCARI ROAD, LEFT INTO NERINA ROAD, LEFT INTO STANLEY COPLEY DRIVE, LEFT INTO LUPIN ROAD AROUND THE TRAFFIC CIRCLE, INTO TULIP ROAD, AROUND THE CIRCLE INTO CROCUS ROAD, INTO DAHLIA ROAD, TURNING RIGHT INTO LARKSPUR ROAD, THEN TURNING LEFT INTO ALPINE ROAD, PROCEED ALONG ALPINE ROAD INTO INTERSITE AVENUE, THEN LEFT INTO ILALA ROAD, INTO SUPPLY ROAD, LEFT INTO ELECTRON ROAD, INTO ROYAL PALM, RIGHT INTO INTERSITE AVENUE, INTO ALPINE ROAD PROCEED INTO BRICKFIELD ROAD, TURNING RIGHT INTO RANDLES ROAD, LEFT INTO AN OFF-RAMP TO THE WESTERN FREEWAY (N3), EASTBOUND, ALONG THE N3, TURNING RIGHT INTO BROAD STREET, THEN LEFT INTO WEST STREET, LEFT INTO ALWAL STREET, LEFT INTO ORDINANCE ROAD, LEFT INTO SOLDIERS WAY AND PROCEED TO THE END POINT ON SOLDIERS WAY, 53A. NB: PASSENGERS TO BE PICKED UP AND DROPPED OFF AT THE TAXI STOPS PROVIDED AND AUTHORISED BY THE MUNICIPALITY. RESTRICTED FROM PICKING UP PASSENGERS ALONG THE INNER CIRCLE ROUTE. 12.4 DURBAN TO SYDENHAM AND RETURN FROM APPROVED TAXI RANK 53A ON SOLDIERS WAY, ALONG SOLDIERS WAY, RIGHT INTO PINE STREET, RIGHT INTO RUSSEL STREET, LEFT INTO LEOPOLD STREET, INTO MARKET REOAD, RIGHT INTO SMITH STREET, RIGHT INTO WARWICK AVENUE, LEFT INTO CANNONGATE ROAD, INTO THE WESTERN FREEWAY (N3), WESTBOUND, ALONG N3, LEFT INTO BRICKFIELD ROAD OFF-RAMP. INTO GARTH ROAD, ALONG GARTH ROAD PASSING JESUS DOME CHRISTIAN CENTRE, TURNING RIGHT INTO WATERFALL ROAD, PROCEED STRAIGHT INTO RANDLES ROAD, TURNING RIGHT INTO STANLEY COPLEY DRIVE, TURNING LEFT INTO ALPINE ROAD PROCEED ALONG ALPINE INTO ONTERSITE AVENUE, THEN LEFT INTO ILALA ROAD, INTO SUPPLY ROAD LEFT INTO ELECTRON ROAD, INTO ROYAL PALM, RIGHT INTO INTERSITE AVENUE, INTO ALPINE ROAD PROCEED ALONG ALPINE TURNING RIGHT INTO STANLEY COPELY DRIVE, TO THE RANK ON STANLEY COPLEY DRIVE, NEAR KING GEORGE HOSPITAL 'S MAIN GATE FROM THE RANK ON STANLEY COPLEY DRIVE, OUTSIDE KING GEORGE HOSPITAL, PROCEED STRAIGHT INTO RIPPON ROAD, TURN LEFT INTO ABREY ROAD, INTO SPARKS ROAD, TURNING RIGHT INTO RANDLES ROAD, LEFT ALONG RANDLES INTO WESTERN FREEWAY (N3), EASTBOUND, ALONG THE N3 INTO OLD DUTCH ROAD INTO ALICE STREET, RIGHT INTO GREY STREET, TURNING LEFT INTO COMMERCIAL ROAD LEFT INTO FIELD STREET, RIGHT INTO PRINCE EDWARD STREET, RIGHT INTO SOLDIERS WAY AND PROCEED TO RANK 53A ON SOLDIERS WAYNB: PASSENGERS TO BE PICKED UP AND DROPPED OFF AT THE TAXI STOPS PROVIDED AND AUTHORISED BY THE MUNICIPALITY.RESTRICTED FROM PICKING UP PASSENGERS ALONG THE INNER CIRCLE ROUTE 12.5 DURBAN TO SYDENHAM AND RETURN FROM APPROVED TAXI RANK 53A ON SOLDIERS WAY, ALONG SOLDIERS WAY, RIGHT INTO PINE STREET, RIGHT INTO RUSSELL STREET, LEFT INTO LEOPOLD STREET, INTO MARKET ROAD, RIGHT INTO SMITH STREET, RIGHT INTO WARWICK AVENUE, LEFT INTO CANONGATE ROAD, INTO THE WESTERN FREEWAY (N3), WESTBOUND, ALONG N3, LEFT INTO AN OFF-RAMP TO BRICKFIELD ROAD, ALONG BRICKFIELD ROAD INTO ALPINE ROAD, LEFT INTO FOXGLOVE PLACE, PLACE, TURNING AROUND GOING UP DAHLIA ROAD, TURNING RIGHT INTO MUSCARI ROAD, LEFT INTO NERINA ROAD, LEFT INTO STANLEY COPELY DRIVE, LEFT INTO LUPIN ROAD AROUND THE TRAFFIC CIRCLE, INTO TULIP ROAD, AROUND THE CIRCLE INTO CROCUS ROAD, INTO DAHLIA ROAD, TURNING RIGHT INTO LARKSPUR ROAD, THEN TURNING LEFT INTO ALPINE ROAD, PROCEED ALONG ALPINE INTO ALPINE INTO INTERSITE AVENUE, THEN LEFT INTO ILALA ROAD, INTO SUPPLY ROAD LEFT INTO ELECTRON ROAD, INTO ROYAL PALM, RIGHT INTO INTERSITE AVENUE, INTO ALPINE ROAD PROCEED ALONG ALPINE TURNING RIGHT INTO BRICKFIELD ROAD, TURNING RIGHT INTO RANDLES ROAD, LEFT INTO AN ON-RAMP TO THE WESTERN FREEWAY (N3), EASTBOUND, ALONG THE N3 TURNING RIGHT INTO BROAD STREET, THEN LEFT INTO WEST STREET, LEFT INTO ALIWAL STREET, LEFT INTO ORDNANCE ROAD, LEFT INTO SOLDIERS WAY AND PROCEED TO RANK 53A ON SOLDIERS WAY. NB: PASSENGERS TO BE PICKED UP AND DROPPED OFF AT THE TAXI STOPS PROVIDED AND AUTHORISED BY THE MUNICIPALITY. RESTRICTED FROM PICKING UP PASSENGERS ALONG THE INNER CIRCLE ROUTE. THEATRE LANE), DIRECT AND RETURN.

	transport Department: Transport Province of KwaZulu-Natal	GAZETTE LGKZNG23-2017-SEP REGION: ALL
12.6	ROUTE UP TO INTERSITE AVENUE INTO APINE F ALONG QUAARY ROAD EAST LEFT INTO APINE F BRICKFIELD ROAD TURNING RIGHT INTO RANDI FREEWAY (N3) AND PROCEED ALONG THE DES FROM APPROVED TAXI RANK 53A ON SOLDIERS	G SOLDIERS WAY PROCEED ALONG THE DESCRIBED ROAD LEFT INTO QUARRY ROAD EAST AND RETURN ROAD, LEFT INTO CRESCENT STREET LEFT INTO LES ROAD, LEFT INTO AN ON RAMP INTO WESTERN CRIBED ROUTE(S) TO SOLDIER SWAY TAXI RANK 53A. WAY RIGHT INTO PINE STREET PROCEED ALONG PLEY DRIVE AND PROCEED TURNING RIGHT INTO D UP TO SOLDIERS WAY TAXI RANK 53A.
12.7	RIGHT INTO LOCKSLEY DRIVE RIGHT INTO JAN INTO VARSITY DRIVE INTO MOTTRAMDALE ROA OUTWARD JOURNEY: FROM WESTWOOD MALL INTO MOTTRAMDALE I	

		transport Department: Transport Province of KwaZulu-Natal		GAZETTE LGKZNG23-2017-SEP REGION: ALL		
1)	Application I	Number: APP0092216	2)	Gazette Number: LGKZNG23-2017-SEP		
3)	Applicant: S ID NO. 75102 Association:		4)	Applicant Address: 45 PROTEA ROAD ASHERVILLE, DURBAN KWA ZULU NATAL		
				4091		
5)	Existing Lice ID NO. NOT /	ence Holder: NOT APPLICABLE APPLICABLE	6)	Existing Licence Holder Address: NOT APPLICABLE		
7)	Type of appl	ication: NEW OPERATING LICENCE	8)	Operating Licence Number: NOTAVAILABLE		
9)	Vehicle Type	: MINIBUS TAXI	10)	1 X 9-16 (SEATED) + 0 (STANDING)		
11)	Region: DUR	BAN CENTRAL				
	SOLDIERS WAY, RIGHT INTO PINE STREET, RIGHT INTO RUSSEL STREET, LEFT INTO LEOPOLD STREET, INTO MARKET ROAD, RIGHT INTO SMITH STREET, RIGHT INTO WARWICK AVENUE, LEFT INTO CONNONGATE ROAD, INTO WESTERN FREEWAY (N3), WESTBOUND, ALONG N3, LEFT INTO BRICKFIELD ROAD OFF-RAMP, INTO GARTH ROAD, ALONG GARTH ROAD PASSING JESUS DOME CHRISTIAN CENTRE, TURNING RIGHT INTO WATERFALL ROAD, PROCEED STRAIGHT INTO RANDLES ROAD, TURNING RIGHT INTO STANLEY COPLEY DRIVE, TURNING LEFT INTO ALPINE ROAD, PROCEED ALONG ALPINE INTO INTERSITE AVENUE,THEN LEFT INTO ILALA ROAD, INTO SUPPLY ROAD LEFT INTO ELECTRON ROAD, INTO ROYAL PALM, RIGHT INTO INTERSITE AVENUE, INTO ALPINE ROAD PROCEED ALONG ALPINE TURNING RIGHT INTO STANLEY COPLEY DRIVE, TO THE END POINT ON STANLEY COPLEY DRIVE, NEAR KING GEORGE HOSPITAL'S MAIN GATE, FROM THE STARTING POINT ON STANLEY COPLEY DRIVE, OUTSIDE KING GEORGE HOSPITAL, PROCEED STRAIGHT INTO RIPPON ROAD, TURN LEFT INTO ABREY ROAD, INTO SPARKS ROAD, TURNING RIGHT INTO RANDLES ROAD, LEFT ALONG RANDLES ROAD INTO WESTERN FREEWAY (N3), EASTBOUND, ALONG THE N3, INTO OLD DUTCH ROAD INTO ALICE STREET, RIGHT INTO GREY STREET, TURNING LEFT INTO SOLDIERS WAY AND PROCEED TO THE END POINT ON SOLDIERS WAY, RANK 53A. NB: PASSENGERS TO BE PICKED U AND DROPPED OFF AT THE TAXI STOPS PROVIDED AND AUTHORISED BY THE MUNICIPALITY. RESTRICTED FROM PICKING UP PASSENGERS ALONG THE INNER CIRCLE ROUTE.					
 12.2 FROM DURBAN TO SYDENHAM AND RETURN. FROM APPROVED TAXI RANK 53A ON SC ALONG SOLDIERS WAY, RIGHT INTO PINE STREET, RIGHT INTO RUSSEL STREET, LEFT STREET, INTO MARKET ROAD, RIGHT INTO SMITH STREET, RIGHT INTO WARWICK AVE CONNONGATE ROAD, INTO WESTERN FREEWAY (N3), WESTBOUND, ALONG N3, LEFT II RAMP TO BRICKFIELD ROAD, ALONG BRICKFIELD ROAD INTO ALPINE ROAD, (OUTBOUT TURN LEFT STANLEY COPLEY DRIVE AND PROCEED TO RANK OUTSIDE KING GEORGE INBOUND JOURNEY: FROM RANK OUTSIDE KING GEORGE V HOSPITAL ALONG STANLE DRIVE, TURN RIGHT INTO BRICKFIELD), TURNING RIGHT INTO RANDLES ROAD, LEFT IN RAMP TO THE WESTERN FREEWAY (N3), EASTBOUND, ALONG THE N3 INTO OLD DUTC ALICE STREET, TURNING RIGHT INTO SOLDIERS WAY AND PROCEED TO THE END POIL SOLDIERS WAY, RANK 53A.ALTERNATIVELY: PROCEED WITH ALPINE ROAD, TURN LEFT FOXGLOVE PLACE, LEFT INTO MUSCARI ROAD, LEFT INTO NERINA ROAD AND RIGHT INTO SOLDIERS WAY AND RETURN. NB: PASSENGERS TO BE PICKED UP AND DROPPED OFF AT THE TAXI STOPS PROVIDE AUTHORISED BY THE MUNICIPALITY. RESTRICTED FROM PICKING UP PASSENGERS A INNER CIRCLE ROUTE. 				IT INTO RUSSEL STREET, LEFT INTO LEOPOLD ET, RIGHT INTO WARWICK AVENUE, LEFT INTO 'ESTBOUND, ALONG N3, LEFT INTO AN OFF- INTO ALPINE ROAD, (OUTBOUND JOURNEY: RANK OUTSIDE KING GEORGE V HOSPITAL, SE V HOSPITAL ALONG STANLEY COPLEY INTO RANDLES ROAD, LEFT INTO AN OFF- LONG THE N3 INTO OLD DUTCH ROAD INTO ND PROCEED TO THE END POINT ON WITH ALPINE ROAD, TURN LEFT INTO TO NERINA ROAD AND RIGHT INTO STANLEY HOSPITAL AND RETURN. AT THE TAXI STOPS PROVIDED AND		



transport

Department: Transport **Province of KwaZulu-Natal** GAZETTE LGKZNG23-2017-SEP REGION: ALL

12.3 FROM DURBAN TO SYDENHAM AND RETURN.

FROM TAXI RANK 53A ON SOLDIERS WAY, ALONG SOLDIERS WAY, RIGHT INTO PINE STREET, RIGHT INTO RUSSELL STREET, LEFT INTO LEOPOLD STREET, INTO MARKET ROAD, RIGHT INTO SMITH STREET, RIGHT INTO WARWICK AVENUE, LEFT INTO CANONGATE ROAD, INTO THE WESTERN FREEWAY (N3), WESTBOUND, ALONG N3, LEFT INTO AN OFF-RAMP TO BRICKFIELD ROAD, ALONG BRICKFIELD ROAD, INTO ALPINE ROAD, LEFT INTO FOXGLOVE PLACE, TURNING AROUND GOING UP DAHLIA ROAD, TURNING RIGHT INTO MUSCARI ROAD, LEFT INTO NERINA ROAD, LEFT INTO STANLEY COPLEY DRIVE, LEFT INTO LUPIN ROAD AROUND THE TRAFFIC CIRCLE, INTO TULIP ROAD, AROUND THE CIRCLE INTO CROCUS ROAD, INTO DAHLIA ROAD, TURNING RIGHT INTO LARKSPUR ROAD, THEN TURNING LEFT INTO ALPINE ROAD, PROCEED ALONG ALPINE ROAD INTO INTERSITE AVENUE, THEN LEFT INTO ILALA ROAD, INTO SUPPLY ROAD, LEFT INTO ELECTRON ROAD, INTO ROYAL PALM, RIGHT INTO INTERSITE AVENUE, INTO ALPINE ROAD PROCEED INTO BRICKFIELD ROAD, TURNING RIGHT INTO RANDLES ROAD, LEFT INTO AN OFF-RAMP TO THE WESTERN FREEWAY (N3), EASTBOUND, ALONG THE N3, TURNING RIGHT INTO BROAD STREET, THEN LEFT INTO WEST STREET, LEFT INTO ALWAL STREET, LEFT INTO ORDINANCE ROAD, LEFT INTO SOLDIERS WAY AND PROCEED TO THE END POINT ON SOLDIERS WAY, 53A. NB: PASSENGERS TO BE PICKED UP AND DROPPED OFF AT THE TAXI STOPS PROVIDED AND AUTHORISED BY THE MUNICIPALITY. RESTRICTED FROM PICKING UP PASSENGERS ALONG THE INNER CIRCLE ROUTE. DURBAN TO SYDENHAM AND RETURN FROM APPROVED TAXI RANK 53A ON SOLDIERS WAY, ALONG 12.4 SOLDIERS WAY, RIGHT INTO PINE STREET, RIGHT INTO RUSSEL STREET, LEFT INTO LEOPOLD STREET, INTO MARKET REOAD, RIGHT INTO SMITH STREET, RIGHT INTO WARWICK AVENUE, LEFT INTO CANNONGATE ROAD, INTO THE WESTERN FREEWAY (N3), WESTBOUND, ALONG N3, LEFT INTO BRICKFIELD ROAD OFF-RAMP. INTO GARTH ROAD, ALONG GARTH ROAD PASSING JESUS DOME CHRISTIAN CENTRE, TURNING RIGHT INTO WATERFALL ROAD, PROCEED STRAIGHT INTO RANDLES ROAD, TURNING RIGHT INTO STANLEY COPLEY DRIVE, TURNING LEFT INTO ALPINE ROAD PROCEED ALONG ALPINE INTO ONTERSITE AVENUE, THEN LEFT INTO ILALA ROAD, INTO SUPPLY ROAD LEFT INTO ELECTRON ROAD, INTO ROYAL PALM, RIGHT INTO INTERSITE AVENUE, INTO ALPINE ROAD PROCEED ALONG ALPINE TURNING RIGHT INTO STANLEY COPELY DRIVE, TO THE RANK ON STANLEY COPLEY DRIVE, NEAR KING GEORGE HOSPITAL 'S MAIN GATE FROM THE RANK ON STANLEY COPLEY DRIVE, OUTSIDE KING GEORGE HOSPITAL, PROCEED STRAIGHT INTO RIPPON ROAD, TURN LEFT INTO ABREY ROAD, INTO SPARKS ROAD, TURNING RIGHT INTO RANDLES ROAD, LEFT ALONG RANDLES INTO WESTERN FREEWAY (N3), EASTBOUND, ALONG THE N3 INTO OLD DUTCH ROAD INTO ALICE STREET, RIGHT INTO GREY STREET, TURNING LEFT INTO COMMERCIAL ROAD LEFT INTO FIELD STREET, RIGHT INTO PRINCE EDWARD STREET, RIGHT INTO SOLDIERS WAY AND PROCEED TO RANK 53A ON SOLDIERS WAYNB: PASSENGERS TO BE PICKED UP AND DROPPED OFF AT THE TAXI STOPS PROVIDED AND AUTHORISED BY THE MUNICIPALITY.RESTRICTED FROM PICKING UP PASSENGERS ALONG THE INNER CIRCLE ROUTE 12.5 DURBAN TO SYDENHAM AND RETURN FROM APPROVED TAXI RANK 53A ON SOLDIERS WAY, ALONG SOLDIERS WAY, RIGHT INTO PINE STREET, RIGHT INTO RUSSELL STREET, LEFT INTO LEOPOLD STREET, INTO MARKET ROAD, RIGHT INTO SMITH STREET, RIGHT INTO WARWICK AVENUE, LEFT INTO CANONGATE ROAD, INTO THE WESTERN FREEWAY (N3), WESTBOUND, ALONG N3, LEFT INTO AN OFF-RAMP TO BRICKFIELD ROAD, ALONG BRICKFIELD ROAD INTO ALPINE ROAD, LEFT INTO FOXGLOVE PLACE, PLACE, TURNING AROUND GOING UP DAHLIA ROAD, TURNING RIGHT INTO MUSCARI ROAD, LEFT INTO NERINA ROAD, LEFT INTO STANLEY COPELY DRIVE, LEFT INTO LUPIN ROAD AROUND THE TRAFFIC CIRCLE, INTO TULIP ROAD, AROUND THE CIRCLE INTO CROCUS ROAD, INTO DAHLIA ROAD, TURNING RIGHT INTO LARKSPUR ROAD, THEN TURNING LEFT INTO ALPINE ROAD, PROCEED ALONG ALPINE INTO ALPINE INTO INTERSITE AVENUE, THEN LEFT INTO ILALA ROAD, INTO SUPPLY ROAD LEFT INTO ELECTRON ROAD, INTO ROYAL PALM, RIGHT INTO INTERSITE AVENUE, INTO ALPINE ROAD PROCEED ALONG ALPINE TURNING RIGHT INTO BRICKFIELD ROAD, TURNING RIGHT INTO RANDLES ROAD, LEFT INTO AN ON-RAMP TO THE WESTERN FREEWAY (N3), EASTBOUND, ALONG THE N3, TURNING RIGHT INTO BROAD STREET, THEN LEFT INTO WEST STREET, LEFT INTO ALIWAL STREET, LEFT INTO ORDNANCE ROAD, LEFT INTO SOLDIERS WAY AND PROCEED TO RANK 53A ON SOLDIERS WAY. NB: PASSENGERS TO BE PICKED UP AND DROPPED OFF AT THE TAXI STOPS PROVIDED AND AUTHORISED BY THE MUNICIPALITY. RESTRICTED FROM PICKING UP PASSENGERS ALONG THE INNER CIRCLE ROUTE. THEATRE LANE), DIRECT AND RETURN.

	Depart Transp		GAZETTE LGKZNG23-2017-SEP REGION: ALL
12.6	ROUTE UP TO IN ALONG QUAARY BRICKFIELD ROA FREEWAY (N3) A FROM APPROVE THE DESCRIBED	TO DURBAN K 53A ON SOLDIERS WAY ALONG SOLDIERS V ITERSITE AVENUE INTO APINE ROAD LEFT IN ROAD EAST LEFT INTO APINE ROAD, LEFT IN AD TURNING RIGHT INTO RANDLES ROAD, LEF IND PROCEED ALONG THE DESCRIBED ROUT D TAXI RANK 53A ON SOLDIERS WAY RIGHT ROUTE(S) UP TO STANLEY COPLEY DRIVE A AD AND CONTINUE AS DECRIBED UP TO SOLI	TO QUARRY ROAD EAST AND RETURN ITO CRESCENT STREET LEFT INTO FT INTO AN ON RAMP INTO WESTERN E(S) TO SOLDIER SWAY TAXI RANK 53A. INTO PINE STREET PROCEED ALONG ND PROCEED TURNING RIGHT INTO
12.7	AA2.SYDENHAM		
	RIGHT INTO LOC	COPLEY DRIVE (SYDENHAM) ALONG STANLE KSLEY DRIVE RIGHT INTO JAN SMUTS HIGHW	VAY LEFT INTO ESSEX TERRACE RIGHT
	OUTWARD JOUR	RIVE INTO MOTTRAMDALE ROAD AND PROCE	ED TO WESTWOOD MALL.
		OD MALL INTO MOTTRAMDALE ROAD LEFT IN: /,LEFT INTO LOCKSLEY DRIVE,LEFT INTO RIP!	

			transport		GAZETTE	
2			Department:		LGKZNG23-2017-SEP	
4	internet		Transport Province of KwaZulu-Natal		REGION: ALL	
1)	Ар	plication N	Number: APP0092225	2)	Gazette Number: LGKZNG23-2017-SEP	
3)	ID			4)	Applicant Address: P.O BOX 2222 NEWCASTLE 2940	
5)		isting Lice NO. 55030	nce Holder: HP MOLOI 35519089	6)	Existing Licence Holder Address: P.O BOX 141367 MADADENI KWAZULU-NATAL 2951	
7)	Ту	pe of appli	cation: NORMAL TRANSFER	8)	Operating Licence Number: LGKZN0103000459	
9)	Ve	hicle Type	: MINIBUS	10)	1 X 13 (SEATED) + 0 (STANDING)	
11)		gion: AMA				
12.1		VOORTRE PROCEEE STRAIGH		STRE ADYSM INTO N	EET, TURN RIGHT ENTER ALLEN STREET MITH INTO N3 DROP OFF HARRISMITH AND N3 DROP OFF HARRISMITH AND PROCEED TO	
12.2		FROM NE KIRKLANI	ILE TO VREENIGING. WCASTLE TAXI RANK IN TERMINUS STREE O STREET INTO ALLEN STREET LEFT INTO O GENERAL HERTZORG ROAD LEFT INTO	R34 F	RIGHT INTO R103 LEFT INTO N3 LEFT INTO R54	
12.3		NEWCAS	TLE TO JOHANNESBURG / BARAGWANATI	┥.		
	FROM NEWCASTLE APPROVED TAXI RANK, PROCEED ACROSS TERNINUS STREET INTO VOORTREKKER STREET, TURN LEFT TO KIRKLAND STREET, TURN LEFT TO ALLEN STREET, TURN LEFT TO MEMEL ROAD FROM MEMEL ROAD JOIN R34 AND THEN PROCEED UP TO N3 AND THEN RIGH TO JOHANNESBURG. PROCEED WITH N3 LEFT INTO M2 WEST AND THEN OFF-RAMP LEFT INTO HARROW ROAD AND THEN LEFT INTO MOSELEY ROAD, STREET, TURN RIGHT INTO END STREET INT JEPPE STREET RIGHT INTO VONVEILEGH THEN LEFT INTO PLEIN STREET AND THEN TURN RISSIK STREET TURN RIGHT BEVIERS STREET TURN LEFT INTO WANDERERS STREET LEFT INTO PARK CIT' TAXI RANK. FROM N3 TURN LEFT INTO N12 TURN LEFT INTO OLD POTCHESTROOM ROAD TURN LEFT INTO BARAGWANATH RANK.					
12.4		NEWCAS	TLE TAXI RANK TO PIET RETIEF.			
	FROM NEWCASTLE TAXI RANK ENTER TERMINUS STREET, TURN RIGHT AT VOORTREKKER STREET, PROCEED STRAIGHT TURN LEFT AT KIRKLAND STREET, TURN LEFT INTO ALLEN STREET PROCEED STRAIGHT, TURN LEFT NEAR R T L OFFICE INTO N11 ROAD PROCEED STRAIGHT, TURN RIGHT AT DE KOCK STREET INTO R543, PROCEED STRAIGHT VIA VUKUZAKHE TOWNSHIP PROCEED ALONG R543 ENTER VAN REBEEK STREET AT WAKKERSTROOM ENTER R543 PROCEED STRAIGHT VIA ZUIDEND STREET PROCEED STRAIGHT TURN LEFT INTO WESTEND STREET ENTER APPROVED PIET RETIEF TAXI RANK. RETURN WITH SAME ROUTE TO NEWCASTLE.					
12.5		NEWCAS	TLE TO ERMELO.			
		-	WCASTLE TAXI RANK LEFT KIRKLAND LEF NO LOADING AND OFFLOADING ALONG N			
12.6		NEWCAS	TLE TO STANDERTON.			
		ALLEN ST	REET LEFT N11 INTO R23 LEFT TO STAND	-	REET TURN LEFT KIRKLAND STREET INTO DN TAXI RANK AND RETURN.	
12.7		NEWCAS	TLE TO SPRINGS.			
		FROM NEWCASTLE TAXI RANK LEFT VOORTREKKER STREET TURN LEFT KIRKLAND STREET INTO ALLEN STREET LEFT N11 INTO R23 LEFT TO STANDERTON, PROCEED TO BULFOUR TURN LEFT NIGEI TO SPRINGS TAXI RANK AND RETURN.				



REGISTER OF NOMINATIONS: TO THE BOARD OF TRUSTEES OF THE RBIDZ

NOMINEES TO THE BOARD OF DIRECTORS OF THE RICHARDS BAY INDUSTRIAL DEVELOPMENT ZONE		
1.LERATO HERRIETTE MOTHAE	34.NATHI MTHETHWA	67. CYNTHIA PUMLA VILAKAZI
2.SANDILE JOMO	35.MAPULE MIRRIAM	68. SILAS
KESWA	GUGU	ZWELAKHE
REOWA	MASHITENG	HLOPHE
3.AYANDA	36.SIMPHIWE	69.SANELE
MAKHANYA	THOBELA	SIYABONGA ZONDI
4.ANDILE	37.WILLINGTON	70. SAKHILE GLEN
MAHLALUTYE	DIDIBHUKU	NGCOBO
	THWALA	
5.MICHAEL	38.VUKANI LEONARD	71. ELPHAS
SASS	MEMELA	FELOKWAKHE
		MBATHA
6.ZAMINHLANHLA	39.GEORGE NAPE	72. MBALI NDLOVU
NDLELA	MOJAPELO	
7.MBALI THULILE	40. MONWABISI COLLIN	
BARBARA	NCIKI	
NDLOVU		
8.ZOLA LUXOLO	41.MAMBANA HERBERT	
FIHLANI	MADONSELA	
9.JABULISILE BUSISIWE	42.SIBUSISO	
NXUMALO	MTHETHWA	
10.MALEHO MARGARET	43.MBUSISWA	
11.PATRICK ROY		
MNISI 12.TONIE MOSES	MHLONGO	
MBHEDHLI	45.CALVIN MKHABELA	
13.MOSES	46.KHEEPE LAWRENCE	
MADONDO	MOREMI	

NOMINEES TO THE BOARD OF DIRECTORS OF THE RICHARDS BAY		
INDUSTRIAL DEVELOPMENT ZONE		
14. DR MARK	47.PHINDILE	
BUSSIN	MBANJWA	
15.IVAN	48.DR. MOIRA NOBUHLE	
STEENKAMP	NDLOVU	
16.FAIZAL	49.RAJESH	
DOCRAT	JOCK	
17.SURESH	50.VUYO LINDELWE	
NAIDOO	MTHETHWA	
18. PETER JOHN	51.LINDIWE GOODNESS	
VELDHUIZEN	THANJEKWAYO	
19.RONNIE SAMUEL	52.CRAIG	
MOKOENA	SPARG	
20.BONGANI THEODORE	53.PATIENCE NOSIPHO	
SHEZI	NQETO	
21.YAASIR	54.ZANELE	
HAFFEJEE	MONNAKGOTLA	
22.ABDUL QADIR	55.JIM	
OSMAN	MATSHO	
23.MATSHEDISO JOY	56.JERICO LINDELANI	
NDLOVU	МАТНАВА	
24. ADV. EDWIN M	57. SANDILE	
MPHAHLELE	ZUMA	
25.NONDUDUZO S	58.MDUDUZI	
KHESWA	NKOMO	
26.PETER	59. RASHID AMOD SADECK	
MUKHELI	PATEL	
27.RASHIED	60.THOKOZILE	
ESSOP CA(SA)	SHEZI	
28.NTUTHUZEKO	61.RAYMOND BONGINKOSI MFANKHONA	
APRIL	NGCOBO	
29.CLIVE DOUGLAS	62.MOHLOMI RONALD	
KNEALE	NKOPANE	
30.LUFUNO	63.EUPHEMIA BUYSIWE	
MOTSHERANE	NGUBANE	
31.ORBET	64.THOLANG WILLIAM	
CHAKARISA	TSABO	
32.ZANDILE	65.THEMBISA	
KABINI	JIMANA	
33. NOKUTHULA JOYFUL	66.SINENHLANHLA THULELENI	
NDLOVU	MTHEMBU	

This gazette is also available free online at www.gpwonline.co.za

Printed by and obtainable from the Government Printer, Bosman Street, Private Bag X85, Pretoria, 0001. Contact Centre Tel: 012-748 6200. eMail: info.egazette@gpw.gov.za Publications: Tel: (012) 748 6053, 748 6061, 748 6065