

KwaZulu-Natal Province KwaZulu-Natal Provinsie

ISIFUNDAZWE SAKWAZULU-NATALI

Provincial Gazette • Provinsiale Koerant • Igazethi Yesifundazwe


(Registered at the post office as a newspaper) • (As 'n nuusblad by die poskantoor geregistreer) (Irejistiwee njengephephandaba eposihhovisi)

PIETERMARITZBURG

Vol. 12

19 JULY 2018 19 JULIE 2018 19 KUNTULIKAZI 2018 No. 1975

PART1 OF 2



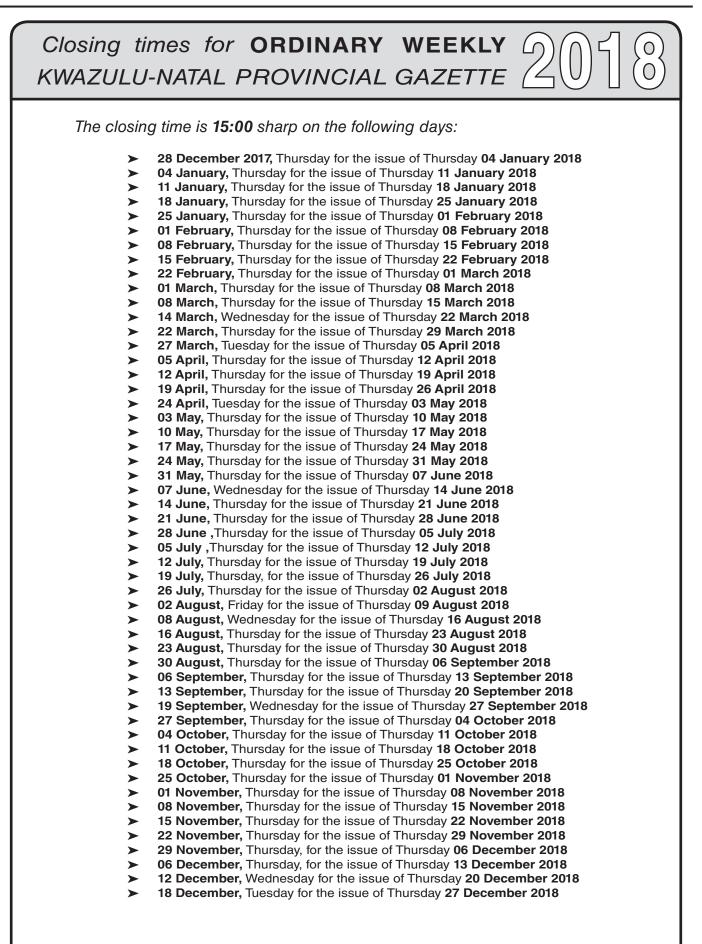
IMPORTANT NOTICE:

THE GOVERNMENT PRINTING WORKS WILL NOT BE HELD RESPONSIBLE FOR ANY ERRORS THAT MIGHT OCCUR DUE TO THE SUBMISSION OF INCOMPLETE / INCORRECT / ILLEGIBLE COPY.

NO FUTURE QUERIES WILL BE HANDLED IN CONNECTION WITH THE ABOVE.

CONTENTS

		Gazette	Page
		No.	No.
	GENERAL NOTICES • ALGEMENE KENNISGEWINGS		
29	Municipal Systems Act (32/2000): Dr Nkosazana Dlamini Zuma Local Municipality: Final Budget and tariffs of charges for 2018/2019	1975	11
	PROVINCIAL NOTICES • PROVINSIALE KENNISGEWINGS		
81	Local Government: Municipal Structures Act, 1998: By-Election in Ward 7 of the Umngeni Municipality	1975	13
81	Plaaslike Regering: Munisipale Strukture, 1998: Tussenverkiesing in Wyk 7 van die Umngeni Munisipaliteit	1975	14
82	National Environmental Management: Protected Areas Act (57/2003): Consultation process in terms of the act: Intention to declare the Meycol Nature Reserve	1975	15
83	KwaZulu-Natal land Administration Act and Immovable Asset Management Act (2/2014): KwaZulu-Natal		
	Department of Public Works: Portion No. 15 of Farm No. 1064, Swartzkoop	1975	18
28	Road Carrier Permits: KwaZulu-Natal	1975	19



LIST OF TARIFF RATES FOR PUBLICATION OF NOTICES

COMMENCEMENT: 1 APRIL 2018

NATIONAL AND PROVINCIAL

Notice sizes for National, Provincial & Tender gazettes 1/4, 2/4, 3/4, 4/4 per page. Notices submitted will be charged at R1008.80 per full page, pro-rated based on the above categories.

Pricing for National, Provincial - Variable Priced Notices						
Notice Type	New Price (R)					
Ordinary National, Provincial	1/4 - Quarter Page	252.20				
Ordinary National, Provincial	2/4 - Half Page	504.40				
Ordinary National, Provincial	3/4 - Three Quarter Page	756.60				
Ordinary National, Provincial	4/4 - Full Page	1008.80				

EXTRA-ORDINARY

All Extra-ordinary National and Provincial gazette notices are non-standard notices and attract a variable price based on the number of pages submitted.

The pricing structure for National and Provincial notices which are submitted as **Extra ordinary submissions** will be charged at R3026.32 per page.

The **Government Printing Works** (**GPW**) has established rules for submitting notices in line with its electronic notice processing system, which requires the use of electronic *Adobe* Forms. Please ensure that you adhere to these guidelines when completing and submitting your notice submission.

CLOSING TIMES FOR ACCEPTANCE OF NOTICES

- 1. The *Government Gazette* and *Government Tender Bulletin* are weekly publications that are published on Fridays and the closing time for the acceptance of notices is strictly applied according to the scheduled time for each gazette.
- 2. Please refer to the Submission Notice Deadline schedule in the table below. This schedule is also published online on the Government Printing works website <u>www.gpwonline.co.za</u>

All re-submissions will be subject to the standard cut-off times. All notices received after the closing time will be rejected.

Government Gazette Type	Publication Frequency	Publication Date	Submission Deadline	Cancellations Deadline
National Gazette	Weekly	Friday	Friday 15h00 for next Friday	Tuesday, 15h00 - 3 working days prior to publication
Regulation Gazette	Weekly	Friday	Friday 15h00 for next Friday	Tuesday, 15h00 - 3 working days prior to publication
Petrol Price Gazette	Monthly	Tuesday before 1st Wednesday of the month	One day before publication	1 working day prior to publication
Road Carrier Permits	Weekly	Friday	Thursday 15h00 for next Friday	3 working days prior to publication
Unclaimed Monies (Justice, Labour or Lawyers)	January / September 2 per year	Last Friday	One week before publication	3 working days prior to publication
Parliament (Acts, White Paper, Green Paper)	As required	Any		3 working days prior to publication
Manuals	Bi- Monthly	2nd and last Thursday of the month	One week before publication	3 working days prior to publication
State of Budget (National Treasury)	Monthly	30th or last Friday of the month	One week before publication	3 working days prior to publication
Legal Gazettes A, B and C	Weekly	Friday	One week before publication	Tuesday, 15h00 - 3 working days prior to publication
Tender Bulletin	Weekly	Friday	Friday 15h00 for next Friday	Tuesday, 15h00 - 3 working days prior to publication
Gauteng	Weekly	Wednesday	Two weeks before publication	3 days after submission deadline
Eastern Cape	Weekly	Monday	One week before publication	3 working days prior to publication
Northern Cape	Weekly	Monday	One week before publication	3 working days prior to publication
North West	Weekly	Tuesday	One week before publication	3 working days prior to publication
KwaZulu-Natal	Weekly	Thursday	One week before publication	3 working days prior to publication
Limpopo	Weekly	Friday	One week before publication	3 working days prior to publication
Mpumalanga	Weekly	Friday	One week before publication	3 working days prior to publication
Gauteng Liquor License Gazette	Monthly	Wednesday before the First Friday of the month	Two weeks before publication	3 working days after submission deadline
Northern Cape Liquor License Gazette	Monthly	First Friday of the month	Two weeks before publication	3 working days after submission deadline
National Liquor License Gazette	Monthly	First Friday of the month	Two weeks before publication	3 working days after submission deadline
Mpumalanga Liquor License Gazette	Bi-Monthly	Second & Fourth Friday	One week before publication	3 working days prior to publication

EXTRAORDINARY GAZETTES

3. *Extraordinary Gazettes* can have only one publication date. If multiple publications of an *Extraordinary Gazette* are required, a separate Z95/Z95Prov *Adobe* Forms for each publication date must be submitted.

NOTICE SUBMISSION PROCESS

- 4. Download the latest *Adobe* form, for the relevant notice to be placed, from the **Government Printing Works** website <u>www.gpwonline.co.za</u>.
- 5. The *Adobe* form needs to be completed electronically using *Adobe Acrobat / Acrobat Reader*. Only electronically completed *Adobe* forms will be accepted. No printed, handwritten and/or scanned *Adobe* forms will be accepted.
- 6. The completed electronic *Adobe* form has to be submitted via email to <u>submit.egazette@gpw.gov.za</u>. The form needs to be submitted in its original electronic *Adobe* format to enable the system to extract the completed information from the form for placement in the publication.
- 7. Every notice submitted **must** be accompanied by an official **GPW** quotation. This must be obtained from the *eGazette* Contact Centre.
- 8. Each notice submission should be sent as a single email. The email **must** contain **all documentation relating to a particular notice submission**.
 - 8.1. Each of the following documents must be attached to the email as a separate attachment:
 - 8.1.1. An electronically completed Adobe form, specific to the type of notice that is to be placed.
 - 8.1.1.1. For National *Government Gazette* or *Provincial Gazette* notices, the notices must be accompanied by an electronic Z95 or Z95Prov *Adobe* form
 - 8.1.1.2. The notice content (body copy) **MUST** be a separate attachment.
 - 8.1.2. A copy of the official **Government Printing Works** quotation you received for your notice . (*Please see Quotation section below for further details*)
 - 8.1.3. A valid and legible Proof of Payment / Purchase Order: **Government Printing Works** account customer must include a copy of their Purchase Order. **Non-Government Printing Works** account customer needs to submit the proof of payment for the notice
 - 8.1.4. Where separate notice content is applicable (Z95, Z95 Prov and TForm 3, it should **also** be attached as a separate attachment. (*Please see the Copy Section below, for the specifications*).
 - 8.1.5. Any additional notice information if applicable.
- 9. The electronic *Adobe* form will be taken as the primary source for the notice information to be published. Instructions that are on the email body or covering letter that contradicts the notice form content will not be considered. The information submitted on the electronic *Adobe* form will be published as-is.
- 10. To avoid duplicated publication of the same notice and double billing, Please submit your notice ONLY ONCE.
- 11. Notices brought to **GPW** by "walk-in" customers on electronic media can only be submitted in *Adobe* electronic form format. All "walk-in" customers with notices that are not on electronic *Adobe* forms will be routed to the Contact Centre where they will be assisted to complete the forms in the required format.
- 12. Should a customer submit a bulk submission of hard copy notices delivered by a messenger on behalf of any organisation e.g. newspaper publisher, the messenger will be referred back to the sender as the submission does not adhere to the submission rules.

QUOTATIONS

- 13. Quotations are valid until the next tariff change.
 - 13.1. Take note: GPW's annual tariff increase takes place on 1 April therefore any quotations issued, accepted and submitted for publication up to 31 March will keep the old tariff. For notices to be published from 1 April, a quotation must be obtained from GPW with the new tariffs. Where a tariff increase is implemented during the year, GPW endeavours to provide customers with 30 days' notice of such changes.
- 14. Each quotation has a unique number.
- 15. Form Content notices must be emailed to the eGazette Contact Centre for a quotation.
 - 15.1. The *Adobe* form supplied is uploaded by the Contact Centre Agent and the system automatically calculates the cost of your notice based on the layout/format of the content supplied.
 - 15.2. It is critical that these *Adobe* Forms are completed correctly and adhere to the guidelines as stipulated by **GPW**.

16. APPLICABLE ONLY TO GPW ACCOUNT HOLDERS:

- 16.1. GPW Account Customers must provide a valid GPW account number to obtain a quotation.
- 16.2. Accounts for **GPW** account customers **must** be active with sufficient credit to transact with **GPW** to submit notices.
 - 16.2.1. If you are unsure about or need to resolve the status of your account, please contact the GPW Finance Department prior to submitting your notices. (If the account status is not resolved prior to submission of your notice, the notice will be failed during the process).

17. APPLICABLE ONLY TO CASH CUSTOMERS:

- 17.1. Cash customers doing **bulk payments** must use a **single email address** in order to use the **same proof of payment** for submitting multiple notices.
- 18. The responsibility lies with you, the customer, to ensure that the payment made for your notice(s) to be published is sufficient to cover the cost of the notice(s).
- 19. Each quotation will be associated with one proof of payment / purchase order / cash receipt.
 - 19.1. This means that the quotation number can only be used once to make a payment.

COPY (SEPARATE NOTICE CONTENT DOCUMENT)

- 20. Where the copy is part of a separate attachment document for Z95, Z95Prov and TForm03
 - 20.1. Copy of notices must be supplied in a separate document and may not constitute part of any covering letter, purchase order, proof of payment or other attached documents.

The content document should contain only one notice. (You may include the different translations of the same notice in the same document).

20.2. The notice should be set on an A4 page, with margins and fonts set as follows:

Page size = A4 Portrait with page margins: Top = 40mm, LH/RH = 16mm, Bottom = 40mm; Use font size: Arial or Helvetica 10pt with 11pt line spacing;

Page size = A4 Landscape with page margins: Top = 16mm, LH/RH = 40mm, Bottom = 16mm; Use font size: Arial or Helvetica 10pt with 11pt line spacing;

CANCELLATIONS

- 21. Cancellation of notice submissions are accepted by GPW according to the deadlines stated in the table above in point 2. Non-compliance to these deadlines will result in your request being failed. Please pay special attention to the different deadlines for each gazette. Please note that any notices cancelled after the cancellation deadline will be published and charged at full cost.
- 22. Requests for cancellation must be sent by the original sender of the notice and must accompanied by the relevant notice reference number (N-) in the email body.

AMENDMENTS TO NOTICES

23. With effect from 01 October 2015, **GPW** will not longer accept amendments to notices. The cancellation process will need to be followed according to the deadline and a new notice submitted thereafter for the next available publication date.

REJECTIONS

- 24. All notices not meeting the submission rules will be rejected to the customer to be corrected and resubmitted. Assistance will be available through the Contact Centre should help be required when completing the forms. (012-748 6200 or email info.egazette@gpw.gov.za). Reasons for rejections include the following:
 - 24.1. Incorrectly completed forms and notices submitted in the wrong format, will be rejected.
 - 24.2. Any notice submissions not on the correct Adobe electronic form, will be rejected.
 - 24.3. Any notice submissions not accompanied by the proof of payment / purchase order will be rejected and the notice will not be processed.
 - 24.4. Any submissions or re-submissions that miss the submission cut-off times will be rejected to the customer. The Notice needs to be re-submitted with a new publication date.

APPROVAL OF NOTICES

- 25. Any notices other than legal notices are subject to the approval of the Government Printer, who may refuse acceptance or further publication of any notice.
- 26. No amendments will be accepted in respect to separate notice content that was sent with a Z95 or Z95Prov notice submissions. The copy of notice in layout format (previously known as proof-out) is only provided where requested, for Advertiser to see the notice in final Gazette layout. Should they find that the information submitted was incorrect, they should request for a notice cancellation and resubmit the corrected notice, subject to standard submission deadlines. The cancellation is also subject to the stages in the publishing process, i.e. If cancellation is received when production (printing process) has commenced, then the notice cannot be cancelled.

GOVERNMENT PRINTER INDEMNIFIED AGAINST LIABILITY

- 27. The Government Printer will assume no liability in respect of-
 - 27.1. any delay in the publication of a notice or publication of such notice on any date other than that stipulated by the advertiser;
 - 27.2. erroneous classification of a notice, or the placement of such notice in any section or under any heading other than the section or heading stipulated by the advertiser;
 - 27.3. any editing, revision, omission, typographical errors or errors resulting from faint or indistinct copy.

LIABILITY OF ADVERTISER

28. Advertisers will be held liable for any compensation and costs arising from any action which may be instituted against the Government Printer in consequence of the publication of any notice.

CUSTOMER INQUIRIES

Many of our customers request immediate feedback/confirmation of notice placement in the gazette from our Contact Centre once they have submitted their notice – While **GPW** deems it one of their highest priorities and responsibilities to provide customers with this requested feedback and the best service at all times, we are only able to do so once we have started processing your notice submission.

GPW has a 2-working day turnaround time for processing notices received according to the business rules and deadline submissions.

Please keep this in mind when making inquiries about your notice submission at the Contact Centre.

- 29. Requests for information, quotations and inquiries must be sent to the Contact Centre ONLY.
- 30. Requests for Quotations (RFQs) should be received by the Contact Centre at least **2 working days** before the submission deadline for that specific publication.

PAYMENT OF COST

- 31. The Request for Quotation for placement of the notice should be sent to the Gazette Contact Centre as indicated above, prior to submission of notice for advertising.
- 32. Payment should then be made, or Purchase Order prepared based on the received quotation, prior to the submission of the notice for advertising as these documents i.e. proof of payment or Purchase order will be required as part of the notice submission, as indicated earlier.
- 33. Every proof of payment must have a valid **GPW** quotation number as a reference on the proof of payment document.
- 34. Where there is any doubt about the cost of publication of a notice, and in the case of copy, an enquiry, accompanied by the relevant copy, should be addressed to the Gazette Contact Centre, **Government Printing Works**, Private Bag X85, Pretoria, 0001 email: <u>info.egazette@gpw.gov.za</u> before publication.
- 35. Overpayment resulting from miscalculation on the part of the advertiser of the cost of publication of a notice will not be refunded, unless the advertiser furnishes adequate reasons why such miscalculation occurred. In the event of underpayments, the difference will be recovered from the advertiser, and future notice(s) will not be published until such time as the full cost of such publication has been duly paid in cash or electronic funds transfer into the **Government Printing Works** banking account.
- 36. In the event of a notice being cancelled, a refund will be made only if no cost regarding the placing of the notice has been incurred by the **Government Printing Works**.
- 37. The **Government Printing Works** reserves the right to levy an additional charge in cases where notices, the cost of which has been calculated in accordance with the List of Fixed Tariff Rates, are subsequently found to be excessively lengthy or to contain overmuch or complicated tabulation.

PROOF OF PUBLICATION

- 38. Copies of any of the *Government Gazette* or *Provincial Gazette* can be downloaded from the **Government Printing Works** website <u>www.gpwonline.co.za</u> free of charge, should a proof of publication be required.
- 39. Printed copies may be ordered from the Publications department at the ruling price. The **Government Printing Works** will assume no liability for any failure to post or for any delay in despatching of such *Government Gazette*(s).

GOVERNMENT PRINTING WORKS CONTACT INFORMATION

Physical Address:	Postal Address:	GPW Banking Details:
Government Printing Works	Private Bag X85	Bank: ABSA Bosman Street
149 Bosman Street	Pretoria	Account No.: 405 7114 016
Pretoria	0001	Branch Code: 632-005
For Gazette and Notice submissi	ons: Gazette Submissions:	E-mail: submit.egazette@gpw.gov.za
For queries and quotations, contact: Gazette Contact Centre:		E-mail: info.egazette@gpw.gov.za
		Tel: 012-748 6200
Contact person for subscribers:	Mrs M. Toka:	E-mail: subscriptions@gpw.gov.za
		Tel: 012-748-6066 / 6060 / 6058
		Fax: 012-323-9574

GENERAL NOTICES • ALGEMENE KENNISGEWINGS

NOTICE 29 OF 2018

DR NKOSAZANA DLAMINI ZUMA LOCAL MUNICIPALITY



Notice is hereby given that the Council of Dr Nkosazana Dlamini Zuma has sat on the 31st May 2018 to consider, note and approve the following documents as tabled by the Mayor:

- The Final IDP for 2018/19 financial year in terms of Section 28 (2) of the Municipal Systems Act 32 of 2000, and Section 16 (2) of Municipal Finance Management Act (56 of 2003),
- The Final SDBIP for 2018/19 financial year in terms of the Municipal Systems Act 32 of 2000 Section 25 and Section 53 (c) of the Municipal Finance Management Act
- The Final SDF for 2018/19 financial year in terms of in terms of Section 28 (2) of the Municipal Systems Act 32 of 2000, and Section 16 (2) of Municipal Finance Management Act (56 of 2003),
- The Final Budget for 2018/19 financial year in terms of Chapter 4 the Municipal Systems Act, No. 32 of 2000, read with Section 22 of the Municipal Finance Management Act, No. 56 of 2003 and in terms of Section 16(1) of the MFMA

FINAL BUDGET AND TARIFFS OF CHARGES FOR 2018/2019

The 2018/2019 Final Budget is now available for viewing in the Municipal Buildings and on the Municipal website and the municipality will assist those who require assistance in the determination of rates payables.

AL BUDGET 213 333.05 721 221.00 198 124.53 412 315.79	BUDGET YEAR 39 222 736.04 3 932 706.93 1 262 823.25	BUDGET YEAR 41 379 986.53 4 149 005.82 1 332 278.53
721 221.00 198 124.53	3 932 706.93 1 262 823.25	4 149 005.82 1 332 278.53
721 221.00 198 124.53	3 932 706.93 1 262 823.25	4 149 005.82 1 332 278.53
198 124.53	1 262 823.25	1 332 278.53
112 215 70	0.40 500 0.4	
+12 313.79	343 580.84	458 482.79
356 000.00	169 089 000.00	180 093 000.00
358 706.34	7 756 076.48	8 182 660.68
579 117.14	32 230 384.47	34 003 060.89
848 706.84	253 928 313.01	269 598 475.23
	358 706.34 579 117.14	358 706.347 756 076.48579 117.1432 230 384.47

EXPENDITURE			
Employee related costs	54 517 688.03	57 747 705.08	60 923 828.86
Councillors remuneration	11 991 369.98	12 638 903.96	13 334 043.68
Programmes	17 590 820.00	18 435 324.28	19 449 267.12
General expenditure	47 215 606.55	49 080 779.59	51 780 296.31
Repairs and maintenance	10 350 201.85	10 567 996.19	11 149 235.98
Other expenditure	26 057 767.91	27 464 887.38	28 975 456.19
Total Operating Expenditure	167 723 454.33	175 935 596.47	185 612 128.13

DESCRIPTION	2018/2019 FINAL BUDGET	2019/2020 BUDGET YEAR	2020/2021 BUDGET YEAR
CAPITAL EXPENDITURE			
Municipal Infrastructure Grant	26 666 000.00	27 149 000.00	28 486 000.00
Integrated National Electrification	13 540 000.00	12 000 000.00	12 000 000.00
Other Expenditure	37 916 240.00	30 542 850.00	32 043 956.75
Total Capital Expenditure	78 122 240.00	69 691 850.00	72 529 956.75
TOTAL BUDGET (OPEX + CAPEX)	245 845 694.33	245 627 446.47	258 142 084.88

DR NDZ TARIFFS OF CHARGES FOR 2018/2019

The Final Tariffs of charges for 2018/2019 of Dr Nkosazana Dlamini Zuma Municipality are hereby given in terms of the Local Government Municipal Systems Act No. 32 of 2000, Municipal Property Rates Act No.6 of 2004 and Local Government Municipal Finance Management Act No. 56 of 2003.

Goods /Service	Dr Nkosazana Dlamini Zuma Municipality Tariffs Include CPI(p/a)	Dr Nkosazana Dlamini Zuma Municipality Proposed Tariffs 2018/2019
RAT01: RESIDENTIAL PROPERTIES	1,45c/R	1,53c/R
RAT02: COMMERCIAL PROPERTIES	2,23c/R	2,35c/R
INDUSTRIAL	2,23c/R	2,35c/R
RAT03: AGRICULTURAL PROPERTIES	0,36c/R	0,38c/R
RAT04: STATE OWNED PROPERTIES	1,45c/R	1,53c/R
RAT05: PSI	0,36c/R	0,38c/R
RAT06: PBO	0,36c/R	0,38c/R
RAT08: TOURISM & HOSPITALITY RURAL	0,72c/R	0,76c/R
RAT10: RESIDENTIAL SMALL HOLDING	1,45c/R	1,53c/R
RAT11: TOURISM & HOSPITALITY URBAN	1,45c/R	1,53c/R
COMMUNAL PROPERTY ASSOCIATIONS	1,45c/R	1,53c/R
RAT12: VACANT LAND	1,45c/R	1,53c/R
RAT15: MUNICIPAL PROPERTIES		
REFUSE REMOVAL		
Government Housing	607,00	639,00
Residential Properties	3 603,00	3 794,00
Residential Properties: Creighton, Bulwer and Donnybrook	1 184,00	1 247,00
Tourism & Hospitality Urban properties	3 603,00	3 794,00
Agriculture & Residential smallholding properties	3 603,00	3 794,00
Business and other properties are billed for the sum of the business within each Centre/Mall/Property.		
Business & Other properties		
Commercial	4 716,00	4 966,00

PROVINCIAL NOTICES • PROVINSIALE KENNISGEWINGS

PROVINCIAL NOTICE 81 OF 2018

DEPARTMENT OF COOPERATIVE GOVERNANCE AND TRADITIONAL AFFAIRS

NOTICE IN TERMS OF SECTION 25(4) OF THE LOCAL GOVERNMENT: MUNICIPAL STRUCTURES ACT, 1998: BY-ELECTION IN WARD 7 OF THE UMNGENI MUNICIPALITY

I, Nomusa Dube-Ncube, Member of the KwaZulu-Natal Executive Council responsible for Local Government and Traditional Affairs, and after consultation with the Electoral Commission, hereby give notice under powers vested in me by section 25(4) of the Local Government: Municipal Structures Act, 1998 (Act No. 117 of 1998), that I have called a by-election in Ward 7 of the uMngeni Municipality as a result of the vacancy that has occurred in the said Ward, and that I have set 22 August 2018 as the date for the said by-election.

Given under my hand at Durban this 11th day of June Two thousand and Eighteen.

MS N. DUBE-NCUBE, MPL

Member of the Executive Council of the Province of KwaZulu-Natal responsible for local government

UMNYANGO WEZOKUBUSA NGOKUBAMBISANA NEZOMDABU

ISAZISO NGOKWESIGABA 25(4) SOMTHETHO WEZINHLAKA ZOMASIPALA WOHULUMENI BASEKHAYA, 1998: UKHETHO LOKUCHIBIYELA KUWADI 7 KUMASIPALA WASOMNGENI

Mina, Nomusa Dube-Ncube, iLungu loMkhandlu oPhethe KwaZulu-Natali elibhekele ezoHulumeni baseKhaya nezoMdabu, ngemuva kokubonisana neKhomishana yoKhetho, ngalokhu ngikhipha isaziso ngokwamandla engiwanikezwe yisigaba 25(4) soMthetho weziNhlaka zoMasipala woHulumeni baseKhaya, 1998 (uMthetho No. 117 ka 1998), sokuthi kuzoba nokhetho lokuchibiyela kuWadi 7 kuMasipala wasoMngeni ngenxa yokuvela kwesikhala kule Wadi, futhi nginquma umhla zi-22 kuNcwaba 2018 njengosuku okuyobanjwa ngalo lolu khetho lokuchibiyela.

Sikhishwe ngaphansi kweSandla sami eThekwini ngalolu suku lomhla zi-11 kuNhlangulana, oNyakeni weziNkulungwane eziMbili neShumi nesiShiyagalombi.

NKK. N DUBE-NCUBE

iLungu loMkhandlu oPhethe esiFundazweni saKwaZulu-Natali elibhekele ezoHulumeni baseKhaya

PROVINSIALE KENNISGEWING 81 VAN 2018

DEPARTEMENT VAN SAMEWERKENDE REGERING EN TRADISIONELE SAKE

KENNISGEWING INGEVOLGE ARTIKEL 25(4) VAN DIE WET OP PLAASLIKE REGERING: MUNISIPALE STRUKTURE, 1998: TUSSENVERKIESING IN WYK 7 VAN DIE UMNGENI MUNISIPALITEIT

Ek, Nomusa Dube-Ncube, Lid van die Uitvoerende Raad van KwaZulu-Natal verantwoordelik vir Plaaslike Regering en Tradisionele Sake, na oorlegpleging met die Verkiesingskommissie, gee hiermee kragtens die bevoegdheid aan my verleen deur artikel 25(4) van die Wet op Plaaslike Regering: Munisipale Strukture, 1998 (Wet No. 117 van 1998), kennis dat ek 'n tussenverkiesing geroep het in Wyk 7 van die uMngeni Munisipaliteit na aanleiding van die vakature wat in die vermelde wyk ontstaan het, en dat ek 22 Augustus 2018 as die datum vir die vermelde tussenverkiesing vasgestel het.

Gegee onder my Hand te Durban op hierdie 11de dag van Junie, Tweeduisend-en-agtien.

MEV N DUBE-NCUBE, LUR

Lid van die Uitvoerende Raad van die Provinsie van KwaZulu-Natal verantwoordelik vir Plaaslike Regering

PROVINCIAL NOTICE 82 OF 2018

KWAZULU-NATAL NATURE CONSERVATION BOARD

CONSULTATION PROCESS IN TERMS OF THE NATIONAL ENVIRONMENTAL MANAGEMENT: PROTECTED AREAS ACT, 2003 (ACT NO. 57 OF 2003): INTENTION TO DECLARE THE MEYCOL NATURE RESERVE

Notice is hereby given by the Member of the Executive Council (MEC) for the Department of Economic Development, Tourism and Environmental Affairs in KwaZulu-Natal, The Honourable Mr. S. Zikalala, of the intention to declare the Meycol Nature Reserve, in terms of Section 23 of the National Environmental Management: Protected Areas Act (Act No. 57 of 2003, as amended). The proposed protected area is located in the Mandeni Local Municipality and the iLembe District Municipality, on the following property at Tugela River mouth, as shown in the accompanying map:

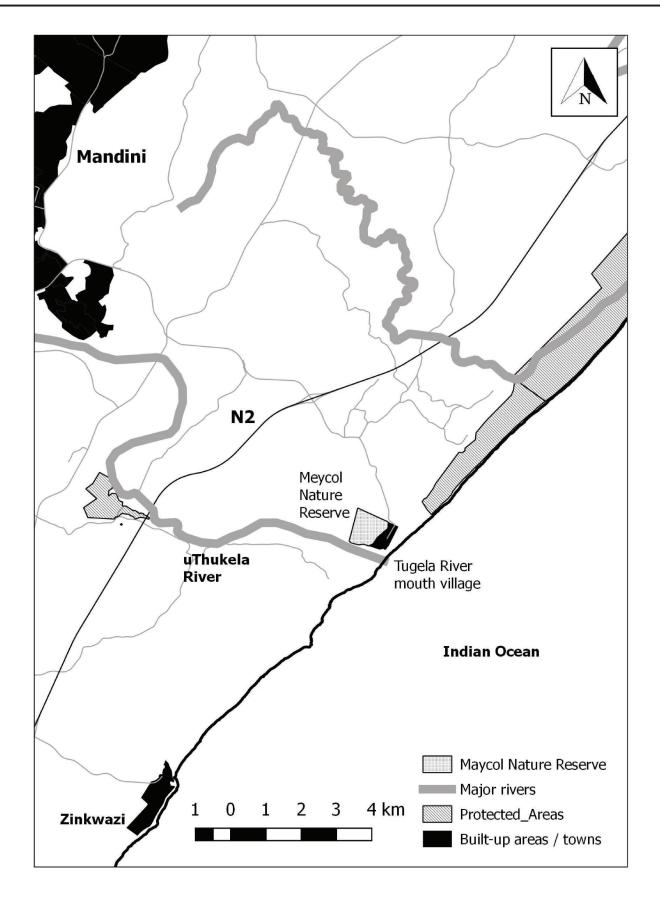
Meycol Nature Reserve:

 The Farm Meycol No. 15399, Registration Division FU, Province of KwaZulu-Natal, in extent 74,0127 ha (seventy four comma zero one two seven hectares) and held under Title Deed T21717/90, and S.G. No. 3793/1980.

Members of the public are hereby invited to submit written representation on or objections to the notice to the proposed declaration of the above-mentioned Nature Reserve, as well as any comments on the management plan for the Meycol Nature Reserve, within 60 days of its publication. All information is available from Ezemvelo KZN Wildlife by requesting the information from Ms Ziningi Hlatshwayo (details shown below).

Written submissions must be lodged with the Chief Executive Officer: Ezemvelo KZN Wildlife, P.O. Box 13053, Cascades, 3202, or fax or email Ms Ziningi Hlatshwayo on fax to email: 0865050051 or email address: hlatshwaz@kznwildlife.com.

Mr S. Zikalala MEC: Economic Development, Tourism and Environmental Affairs KwaZulu-Natal



IBHODI LEZOKONGIWA KWEMVELO KWAZULU-NATAL

UHLELO LOKUXOXISANA NOMPHAKATHI NGOKOHLELO LUKAZWELONKE LOKULAWULWA KWEMVELO: UMTHETHO WOKULAWULWA KWEZINDAWO EZIVIKELEKILE KA-2003 (UMTHETHO KANOMBOLO.57 KA-2003): OKUHLOSWE NGAWO UKUMEMEZELA I-MEYCOL NJENGENDAWO EVIKELEKILE.

Lesi saziso sikhishwa yiLungu loMkhandlu oPhethe eliBhekele umNyango WezokuThuthukiswa koMnotho, ezokuVakasha nezeMvelo KwaZulu-Natal, uMhlonishwa uMnu. S. Zikalala, ngenhloso yokumemezela i-Meycol Nature Reserve ngokwesigaba sama-23 sohlelo lukazwelonke lokulawulwa kwemvelo: UMthetho wokuLawulwa kweziNdawo eziVikelekile (UMthetho kanombolo.57 ka-2003).

Le ndawo evikelekile ehlongozwayo ikulo mhlaba ochazwe lapha ngezansi:

-Meycol Nature Reserve:

 Inombolo ye-Maycol: 15399, ebhaliswe esiGabeni seFU, esifundazweni iKwaZulu-Natal, elinganiswa nama-ha angama-74,0127 engaphansi kwetayitela: T21717/90 neNombolo yeSG ethi: 3793/1980.

Amalungu omphakathi ayanxuswa ukuletha izimvo zawo ezishicilelwe phansi noma izikhalazo ngalesi saziso sokumemezela ngokusemthethweni lendawo evikelekile ebalulwe ngenhla, nokuletha imibono ngohlelo lokulawulwa kwe-Meycol Nature Reserve zingakadluli izinsuku ezingama-60 kukhishwe lesi simemezelo. Yonke imininingwane iyatholakala e-Ezemvelo KZN Wildlife ngokuxhumana noZiningi Hlatshwayo (Imininingwane ikhonjisiwe lapha ngezansi).

Iziphakamiso ezibhalwe phansi kumele ziqondiswe kuMphathi oMkhulu kuleli kheli elilandelayo:

P.O Box 13053, Cascades, 3202 noma ngesikhahlamezi okanye ngobhalonyazi kuZiningi Hlatshwayo kwethi: 0865050051 noma ku:hlatshwaz@kznwildlife.com.

Mnu. S Zikalala

ILungu loMkhandlu oPhethe eliBhekele ukuThuthukiswa koMnotho, ezokuVakasha nezeMvelo KwaZulu-Natal

PROVINCIAL NOTICE 83 OF 2018

KWAZULU-NATAL DEPARTMENT OF PUBLIC WORKS

KWAZULU-NATAL LAND ADMINISTRATION ACT AND IMMOVABLE ASSET MANANGEMENT ACT (ACT No. 2 OF 2014)

NOTICE IN TERMS OF SECTION 5(2)(3) OF KWAZULU-NATAL LAND ADMINISTRATION ACT AND IMMOVABLE ASSET MANANGEMENT ACT (ACT No. 2 OF 2014)

In terms of section 5 (2)(3) of the KwaZulu-Natal Land Administration and Immovable Asset Management Act, (Act No. 02 of 2014) I, Ravigasen R Pillay Member of the Executive Council for Human Settlements and Public Works of the KwaZulu-Natal Provincial Government hereby give notice that I intend letting the under mentioned Provincial State Property through open bid process for the period of five (05) years.

- 1. Property description : Portion No. 15 of Farm No. 1064 Swartzkoop
- 2. Street Address : Ladysmith, St Chads
- Extent : 10.75m²
- 4. Title Deed : Unregistered State Land
- 5. Current Zoning : Community Health Centre
- 6. Current usage : Tuck Shop
- 7. Improvements : Shelves, counter, warmer, fridge

Written representations in regard to the said letting can be made, within thirty (30) days of the publication of this notice to:-

Contact details Head: Public Works Private Bag X9041 PIETERMARITZBURG 3200

Million

Telephonic Enquiries: Mr V.A Ngcobo Tel. No.: 036-638 8031 Fax. No.: 036-638 8099

MR R.R. PILLAY HONOURABLE MEC: HUMAN SETTLEMENT AND PUBLIC WORKS

Date: 21/05/18

		S	transpor Department: Transport Province of Kwa				GAZETTE LGKZNG12-2018-JUL REGION: ALL
1)	Applicatio	n N	umber: APP008	7172	2)	Gazette Number: LG	KZNG12-2018-JUL
3)	Applicant ID NO. 62 Association	111		ASSOCIATION	4)	Applicant Address: 440198 CALUZA RD PHAYIPHINI AREA, I KWA ZULU NATAL 3217	
5)	Existing L ID NO. 49		nce Holder: NP 2 85280088	ZONDO	6)	Existing Licence Ho P.O. BOX 74944 PMBURG KWAZULU-NATAL KWA-ZULU NATAL 3201	older Address:
7)	Type of a OPERATI			ED TRANSFER AND N	EW 8)	Operating Licence N	Number: LKNKZN0111480
9)	Vehicle T	/pe	: MINIBUS TAXI		10)	1 X 9-16 (SEATED) +	0 (STANDING)
11)	Region: L	MG	SUNGUNDLOVU				
12.1	EDENI	DAL RM/	E ROAD, RIGHT	INTO LONGMARKET S	STREET, LI	EFT INTO RETIEF STI	EFT INTO ROAD MR & INTO REET RIGHT INTO STREET AND BOSHOFF
	PIETE	RM	ARITZ STREETS	S INTO PIETERMARITZ INTO WEST STREET, ITO CALUZA ROAD IN	RIGHT INT	O LOOP STREET LEI	T INTO EDENDALE ROAD
12.2	MVUB	JKA	ZI / PAYIPHINI T	O PIETERMARITZBUR	۱G		
	INBOU	ND	ROUTE.				
	LAFFA	NF	ROAD LEFT INTO	PHINI TERMINUS INTO NEVILLE ROAD RIGH TIEF AND BERG STRE	T INTO MA		MORCOM ROAD INTO BERG STREET TO
	ОИТВО	JUC	ND ROUTE.				
	STREE	T F	RIGHT INTO MAY	MINUS INTO RETIEF S OR'S WALK, LEFT INT TRICT ROAD D 1135 T	O NEVILLE	E ROAD, RIGHT INTO	

			transport Department: Transport Province of KwaZulu-Natal			GAZETTE LGKZNG12-2018-JUL REGION: ALL
1)	Ар	plication N	lumber: APP0095142	2)	Gazette Number: LG	KZNG12-2018-JUL
3)	ĪD	NO . 61060	NZIMANDE 15648081 IMPENDLE TAXI ASSOCIATION	4)	Applicant Address: P O BOX 567 AMANZIMTOTI KWAZULU-NATAL	
					4125	
5)			nce Holder: NOT APPLICABLE APPLICABLE	6)	Existing Licence Hol NOT APPLICABLE	lder Address:
7)	Ту	pe of appli	cation: NEW OPERATING LICENCE	8)	Operating Licence N LGKZN0403000056	umber:
9)	Ve	hicle Type	: MINIBUS	10)	1 X 15 (SEATED) + 0	(STANDING)
11)	Re	gion: UMG	SUNGUNDLOVU			
12.1		IMPENDL	E TO BULWER (VIA NEW FOUR CENT).			
		OPERATE NCWADI T TO KWA-H TURN LEF RETURN. FROM BU FORWARI (RESTRIC TAXI RAN TO BE CO DROPPEL	LWER TAXI RANK, TURN RIGHT INTO (R61 D ROUTE, BACK TO IMPENDLE DISTRICTS TED FROM PICKING UP BETWEEN (R617) K, ON FORWARD ROUTE, BUT ON THE RE NVEYED TO IMPENDLE TAXI RANK AND IN O OFF ALONG THE ROUTE, ONLY AT THE T	617) B NANI, SSEN(N PRC 7) BUI AND I BULW TURN IPENI TAXI S	ULWER ROAD AT NEW TURN LEFT INTO UN GERS, RETURN ALON OCEED TURN LEFT IN WER ROAD AND THE MPENDLE TAXI RANK ER ROAD, NCWADI TO ROUTE PICK UP ALL DLE DISTRICTS. BUT F TOPS DESIGNATED B	W FOUR CENT, PASS NAMED ROAD, LEADING G THE SAME ROUTE, TO BULWER TAXI RANK. EN OPERATE AS PER C. URN OFF AND BULWER COMMUTERS INTENDED PASSENGERS TO BE
12.2	2	IMPENDL	E AND DISTRICT TO BULWER (VIA SOLOKO	DHLO)		
		RIGHT IN LEFT AND TURN LEF , THEN RE HALFDEA PASS D13 ALONG TH UNNAMED ALONG TH BULWER RETURN F	PENDLE TAXI RANK, TURN RIGHT INTO MA TO (P127), PROCEED, THEN OPERATE AS I PROCEED ALONG (P127), TILL PASS UMK TINTO (P128), LEADING TO INGWE MUNIC TURN ALONG THE SAME ROAD TILL TURN L, UPPER – MAKHUZENI, BROTHENI, TURN 56, THEN TURN RIGHT TO REJOIN (P128), TE ROUTE, TURN LEFT INTO (R617) BULWI O ROAD LEADING TO KWAHLANGANANI CL TAXI RANK. ROUTE: LWER TAXI RANK, TURN RIGHT INTO (R61	PER R (HOM/ CIPALI N LEF N LEFT PROC ER RC LINIC, SULWE	OUTE (29), CROSS IN AZI LOCATION, CROS TY (BULWER), PICK L INTO (P127), PROCE INTO (P127), PROCE ENTO (P247) CROSS EED TO PICK UP AT DAD AND PROCEED, T DROP OFF PASSENG R ROAD, PROCEED,	IZINGA BRIDGE, TURN S UMKHOMAZI BRIDGE, IP AT LOWER MAKHUZENI ED TO PICK UP AT UMKHOMAZANE RIVER, SOLOKOHLO LOCATION, TURN RIGHT INTO ERS ONLY, RETURN TURN LEFT INTO
		BACK TO	IMPENDLE DISTRICT AND IMPENDLE TAXI D (R617) BULWER ROAD).			

		transport Department: Transport		GAZETTE LGKZNG12-2018-JUL
AND SOUND	NE BUIL	Province of KwaZulu-Natal		REGION: ALL
12.3	STOFFEI	TON TO IMPENDLE.		
	LOCATIO MHOTLOI PROCEEL TURN LEI NTHEBAN TAXI RAN TURN RIC TO STOF	NS: CLARENCE, SIMINZA TRIBAL JNG, PICK UP AND DROP OFF P. D STRAIGHT TO HALFDEAL, TT INTO (P127), PROCEED TILL C E, TURN RIGHT AND CROSS INZ K RETURN ROUTE FROM IMPEN HT INTO (P130), TURN RIGHT IN	N, OPERATE ALONG (D1357), PASS COURT THEN TURN LEFT INTO 9D3 ASSENGERS, RETURN ALONG THE S OSS UMKHOMAZI BRIDGE, PASS UN INGA BRIDGE THEN OPERATE AS P DLE TAXI RANK, TURN RIGHT INTO I TO (P127), THEN OPERATE AS PER I	630, LEADING TO SAME ROUTE AND IKHOMAZI LOCATION, ER ROUTE TO IMPENDLE MAFAHLENI STREET,
12.4				
12.4	FORWAR			
	THERE P EBHALEK EQUTSHI (D1226) T (D1226) A	ROCEED INTO (D1227) PASS ING ISI FROM OKHALWENI TURN RIG NI LOCATION CROSS KWA-NGIV HEN PROCEED TILL CROSS EQU ND (D1227) AT EBHALEKISI AND	PERATE ALONG (A1884) UP TO KWA UGA PRIMARY SCHOOL, OKHALWEN BHT INTO (A1881) CROSS EQUTSHIN I RIVER AND THEN PASS KWA-K.ZUL ITSHINI BRIDGE THEN PROCEED IN THEN PROCEED PASS KWAMHLAKL J AND SENZO STORE TO PICK UP A	NI THEN PROCEED TO I RIVER AND THEN PASS LU THEN TURN LEFT INTO TO INTERSECTION OF JVANA THEN TURN LEFT
	RETURN			
	(D1226) A AND THE UNTIL TU PASS THI KWA-BHE ENTOKO2	ND THEN PROCEED INTO (A188) N RETURN ALONG THE SAME R(RN LEFT INTO (P127) AT THE IN E FOLLOWING DISTRICTS OR LC NCE,KWAQWEBEDE, BRINGTON WENI, WILLOW AND THEN TURI	ECTION OF (D1228) AND (D1226) THE D) LEADING TO SHALLFISH TO PICK (DAD TILL TURN LEFT TO REJOIN (D1 ERSECTION OF (D1226) AND (P127) CATIONS: EPAYIPINI AND (D1234),EI I, STHUNJWANA, MQABULAGUDU, K N LEFT INTO (P130) AND TURN LEFT NK TO PICK UP AND SETTING DOWN	JP AND SETTING DOWN 226) THEN PROCEED THEN PROCEED TILL MBALIYEZWE STORE, WA-KHETHA BRIDGE, INTO MAFAHLENI STREET
	ALTERNA	TIVE.		
	PROCEEI PASS KW TURN LEI CALTEX S POLICE S LOCATIO HENLY D, PLESSISL TAXI RAN STREET, HAVELOC OFF PASS LONGMA	D TILL THE INTERSECTION OF (F A-GOMANE, (D14), PROCEED TIL T INTO (R617) BULWER ROAD, ERVICE STATION, KWA-GEBHA TATION, TURN RIGHT INTO (P7), NS: KWASANTI CLINIC, ELANDSH M, PROCEEED INTO (M70), EDE AER AND PLESSISLAER INDUST K TO DROP OFF AND THEN PRO FURN LEFT INTO HAVELOCK TA K STREET, TURN RIGHT INTO P SENGERS ALONG THE ROUTE, T RKET STREET, PROCEED TILL T ARITZ STREET, PROCEED INTO	T INTO MAFAHLENI STREET, THEN T 130) AND (P127), THEN PROCEED S L THE INTERSECTION OF (P127) AN HEN PROCEED PASS THE FOLLOW SI STORE, BOSTON FARMERS EXCH ELANDSKOP, ELANDSKOP ROAD, P (OP, TAYLORS HALL, KWA-GEZUBUS NDALE ROAD, DAMBUZA, EDENDAL RIAL, MASONS MILL, CAMPS DRIFT, CEED INTO PINE STREET, TURN LEI KI RANK TO DROP OFF AND THEN TH INE STREET, TURN LEFT INTO CHUP URN RIGHT INTO CHAPEL STREET, TU HAVELOCK STREET, TURN LEFT INT	TRAIGHT INTO (P127), D (R617) BULWER ROAD, ING LOCATIONS: BOSTON ANGE AND BOSTON ASS THE FOLLOWING SO, KWA-VULISAKA, E HOSPITAL, TURN INTO HAVELOCK FT INTO HAVELOCK JRN RIGHT INTO RCH STREET, TO DROP LEFT INTO (M70) RN LEFT INTO
	RETURN	ROUTE.		
	BAVERST	OCK STREET, TURN LEFT ITO R	URN LEFT INTO HAVELOCK STREET AILWAY STREET, TURN RIGHT INTO 'E ALL THE WAY BACK TO IMPENDLE	(M70), EDENDALE ROAD,

		transport Department: Transport Province of KwaZulu-Natal	GAZETTE LGKZNG12-2018-JUL REGION: ALL
12.5	13. GOMA	NE TO IMPENDLE.	
	FORWAR	D ROUTE.	
	THE RIVE	ILABAMKHOSI – GOMANE OPERATE ALONG (1351), TILL PROCEED IN R, TURN LEFT INTO (D1224), PROCEED TILL TURN RIGHT INTO (P127 30), TURN LEFT INTO MAFAHLENI STREET, TURN ELFT INTO IMPENDI IP OFF.), PROCEED STRAIGHT
	RETURN	ROUTE	
		PENDLE TAXI RANK, URN RIGHT INTO MAFAHLENI STREET, PROCEE TO (D1351) THEN OPERATE AS PER FORWARD ROUTE BACK TO NHL	
	`	RICTION ON FORWARD ROUTE).	
12.6	GOMANE	TO PIETERMARITZBURG	
	FORWAR	D ROUTE.	
	CROSS T STRAIGH TO PICK I	ILABAMKHOSI – GOMANE OPERATE ALONG (D1351), TILL PROCEED I HE RIVER, TURN LEFT INTO (D1224), PROCEED TILL TURN RIGHT INT T INTO (P130), TURN LEFT INTO MAFAHLENI STREET, TURN LEFT INT JP AND DROP OFF, TURN RIGHT INTO MAFAHLENI STREET, TURN RI D INTO (P127), THEN FOLLOW ROUTE (1) ALL THE WAY TO PIETERMA ROUTE	O (P127), THEN PROCEED O IMPENDLE TAXI RANK GHT INTO (P130), THEN
	FROM HA RANK AN	VELOCK TAXI RANK OPERATE AS PER ROUTE (1) ALL THE WAY BAC D FROM IMPENDLE TAXI RANK FOLLOW FORWARD ROUTE ALL THE ' IKHOSI – GOMANE	
12.7	INGUGA 1	FO DURBAN.	
	PIETERM, PROCEEL RIGHT IN LOCATIOI INTO (M13 OFF PASS PASSENG TOWARD SHERWO PROCEEL TURN RIG	WONGO, INGUGA LOCATION OPERATE AS PER ROUTE (1) ALL THE V ARITZBURG, TURN RIGHT INTO (M50), NEWPORT DRIVE FROM (M70) D INTO RING ROAD, PROCEED TO MURRAY ROAD, TURN LEFT INTO (TO MARKET ROAD, PROCEED INTO (N3) FREEWAY (EAST BOUND) AN NS: ASHBURTON, UMLAAS ROAD, CAMPERDOWN, CATO-RIDGE, PEA 3) FREEWAY, PROCEED TILL PASS POLO PONY, HILLCREST TURN OF SENGERS ONLY, TURN LEFT INTO (M31) OLD MAIN ROAD IN PINETOV GERS ONLY, TURN RIGHT INTO CROMPTON STREET, TURN LEFT TO I S EAST THEN PROCEED LEFT INTO (N3) DURBAN, PROCEED, PASS V OD, TURN LEFT INTO (M13) BEREA ROAD NORTH TO OFF-LOAD ONL' D INTO (M13), OLD DUTCH ROAD, OFFLOAD PASSENGERS AT ENGEN GHT INTO MARKET ROAD, TURN RIGHT INTO SMITH STREET, LEFT IN O MOORE ROAD, TURN LEFT INTO RANK (59B), IN DURBAN.	EDENDALE ROAD, THE CB DOWNES ROAD, TURN ND PASS THE FOLLOWING CE VALLEY, TURN LEFT FF, GILLITS, KLOOF, DROP VN, DROP OFF REJOIN (M13) FREEWAY VESTVILLE, PAVILLION, Y ALONG THE ROUTE, I SERVICE STATION,
	RETURN.		
	TURN RIG AND TUR MARRIAN	NK (59B) IN DURBAN, TURN LEFT INTO MOORE ROAD, TURN RIGHT I GHT INTO MOORE ROAD, TURN RIGHT AND PROCEED INTO WARWICI N LEFT INTO CANNONGATE ROAD, PROCEED INTO (N3) FREEWAY (V HILL TOLL PLAZA, FOLLOW FORWARD ROUTE ALL THE WAY BACK T GA LOCATION.	K AVENUE, PASS MARKET VEST BOUND), PASS

		transport Department:	GAZETTE
	ME BUT	Transport Province of KwaZulu-Natal	REGION: ALL
12.8	IMPENDL	E AND DISTRICTS TO UNDERBERG	
	FORWAR	D ROUTE.	
	RIGHT IN OPERATE TURN RIG HIMEVILL	PENDLE TAXI RANK, TURN RIGHT INTO MAFAHLENI STREET, TURN R TO (P127), THE OPERATE AS PER ROUTE (29), TILL CROSS INZINGA E E AS PER ROUTE (31) TILL PASS (P247), BROTENI STORE, BUSHSIDE, GHT INTO (P252), TURN LEFT INTO (P27), THEN PROCEED INTO (P126) E, TURN LEFT INTO (R617), TURN LEFT INTO OLD MAIN ROAD, TURN JRN RIGHT INTO OLD MAIN ROAD TAXI RANK IN UNDERBERG.	BRIDGE, TURN RIGHT AND NGQIYA, MKHOMAZANA, SANI ROAD, PASS
	ALTERNA	TIVE ROUTE.	
	TURN LEF	27 AT IMBALIYEZWE, KWAMGODI, TURN LEFT INTO (D1225), LEADING FT INTO (D1234), LEADING TO SWAMP, PICK UP AND THEN RETURN A N LEFT TO REJOIN (P127), THEN OPERATE AS PER ROUTE (33) ALL TI	LONG THE SAME ROAD
	PROCEEL	ROUTE. IDERBERG TAXI RANK SITUATED IN OLD MAIN ROAD, TURN LEFT INT D STRAIGHT INTO (R617), TURN RIGHT INTO P126 SANI ROAD, PROCE LL THE WAY BACK TO IMPENDLE DISTRICTS AND IMPENDLE TAXI RA	EED AS PER FORWARD
12.9	THERE PF EBHALEK QUTSHIN THEN PR AT EBHAL NTSHIYAH OF (D1222 TO PICK U THEN PR PROCEEL EMBALIYE MQABULU	WONGO, INGUGA LOCATION, OPERATE ALONG (A1884) UP TO KWA > ROCEED INTO (D1227), PASS INGUGA PRIMARY SCHOOL, OKHALWEN ISI OR FROM OKHALWENI TURN RIGHT INTO (A1881), CROSS QUTSH I LOCATION, CROSS KWA-NGCIVI RIVER, PASS KWA K. ZUMA, THEN T OCEED TILL CROSS QUTSHINI BRIDGE, PROCEED INTO INTERSECTIO LEKISI (KWA-MHLAKUVANA), THEN CROSS THE RIVER, TURN LEFT IN BANTU (SENZO STORE), THEN RETURN ALOOMG THE SAME ROAD TI 8) AND D1226, TURN LEFT TO REJOIN D1226, PROCEED INTO A1880, I JP AND DROP OFF, THEN RETURN ALONG THE SAME ROAD, TURN LI OCEED, TURN LEFT INTO (P127), AT THE INTERSECTION OF (D1226), D TILL PASSING THE FOLLOWING DISTRICTS OR LOCATIONS: EPAYIF EZWE STORE, KWA – BHENC-BHENCE, KWA-QWBEDE, BRINGTON, S" JGUDA KWA- KHETHA-BRIDGE, ENTOKOZWENI, WILLOW, TURN LEFT FAHLENI STREET, TURN LEFT INTO IMPENDLE TAXI RANK	NI, PROCEED TO INI RIVER, PASS FURN LEFT INTO (D1226), DN OF (D1226 AND D1227) TO D1228, LEADING TO LL THE INTERSECTION LEADING TO SHALLFISH EFT TO REJOIN (D1226), AND (P127), THEN PINI AND D1234, THUNJWANA,
	RIGHT IN	PENDLE TAXI RANK, TURN RIGHT INTO MAFAHLENI STREET, TURN R TO (P127), THEN OPERATE AS PER FORWARD ROUTE BACK INTO (P1 ORWARD ROUTE BACK TO INGUGA LOCATION	IGHT INTO (P130), TURN 27) AND THEN OPERATE
12.10	THIS ROA LEADING THE WAY	VAMP OPERATE ALONG (A1869), TURN LEFT INTO (D1234), THEN PRO AD, TURN RIGHT INTO (P127), OR TURN RIGHT INTO (P127), OR TURN TO (EMBALIYEZWE – IN), TURN RIGHT INTO (P127), THEN OPERATE A TO IMPENDLE TAXI RANK	RIGHT INTO (D1225), AS PER ROUTE (34) ALL
		PENDLE TAXI RANK, TURN RIGHT INTO MAFAHLENI STREET, TURN R TO (P127), THEN OPERATE AS PER FORWARD ROUTE BACK TO SWA	
12.11		UKHANYENI MISSION, OPERATE ALONG (D1221), TURN RIGHT (P127) 44) TO IMPENDLE TAXI RANK	, THEN OPERATE AS PER
		PENDLE TAXI RANK, TURN RIGHT INTO MAFAHLENI STREET, TURN R TO (P127), THEN OPERATE AS PER FORWARD ROUTE BACK TO EKUP	
12.12	FROM CC	DME & SEE LOCATION, OPERATE ALONG (D1350), TURN RIGHT INTO (TE (34) TO IMPENDLE TAXI RANK.	
	RETURN	ROUTE	
	RIGHT IN	PENDLE TAXI RANK, TURN RIGHT INTO MAFAHLENI STREET, TURN R TO (P127), THEN OPERATE AS PER FORWARD ROUTE BACK TO COM TION ON FORWARD AND RETURN ROUTE).	

		transport Department: Transport Province of KwaZulu-Natal		GAZETTE LGKZNG12-2018-JUL REGION: ALL
12.13	FORWAR	D ROUTE		
	PHINDAN TURN RIG	GENE, RETURN ALONG THE GHT INTO (D14), LEADING TO CTION OF (A1866) AND (A18	G (D14), TURN RIGHT INTO (A1886), LEA SAME ROAD TILL THE INTERSECTION S STHUNJWANA, TURN RIGHT INTO (P 62), PROCEED, TURN RIGHT INTO (P12 64) TO IMPENDLE TAXI RANK.	N OF (D14) AND (A1886), 2127), OR AT THE
	RETURN	ROUTE		
	RIGHT IN		RIGHT INTO MAFAHLENI STREET, TUR AS PER FORWARD ROUTE BACK TO S TURN ROUTE)	
12.14	FROM NC RIGHT IN PASSENG	TO MAFAHLENI STREET, TU	ALONG (P131), TURN RIGHT INTO (P1 RN LEFT INTO IMPENDLE TAXI RANK 1	30), PROCEED TILL TURN TO PICK UP AND DROP OFF
			IGHT INTO MAFAHLENI STREET, TURN BACK TO NOVUKA LOCATION.	N LEFT INTO (P130), THEN
12.15	INTO (P12 (A1891) A STRAIGH RIGHT TC COURT, N (P129), TI	29) AT THE INTERSECTION (ND (P129), THEN PROCEED T INTO (A1887), LEADING T(REJOIN (P129), THEN PAS XAMALALA CLINIC AND LA LL THE INTERSECTION OF (ATE ALONG (A1886), THEN TURN LEF OF (A1897, TURN RIGHT INTO (P129), A TURN LEFT INTO (A1890), LEADING T O PANINKUKHU AND KWA-NZAMA STO S THE FOLLOWING LOCATIONS: EMAR GAJU SECONDARY SCHOOL, THE PRO P129) AND (P127), PRIOR TO CROSS IN D THEN OPERATE AS PER ROUTE (34	IT THE INTERSECTION OF HE ESKHALENI, PROCEED RE, PROCEED TILL TURN OMENI, NXAMALALA TRIBAL OCEED STRAIGHT ALONG NZINGA BRIDGE, THEN
			RIGHT INTO MAFAHLENI STREET, TUR AS PER FORWARD ROUTE BACK TO IZ	

transport GAZETTE Department: LGKZNG12-2018-JUL Transport **REGION: ALL** Province of KwaZulu-Natal 1) Application Number: APP0095681 2) Gazette Number: LGKZNG12-2018-JUL 3) Applicant: BB ZUKE 4) **Applicant Address:** ID NO. 7309065320085 J 1560 UMLAZI TOWNSHIP P. O. UMLAZI Association: DURBAN LINER TAXI ASSOCIATION DURBAN **KWA-ZULU NATAL** 4031 Existing Licence Holder: NOT APPLICABLE **Existing Licence Holder Address:** 5) 6) ID NO. NOT APPLICABLE NOT APPLICABLE Type of application: NEW OPERATING LICENCE 8) **Operating Licence Number: NOTAVAILABLE** 7) Vehicle Type: MINIBUS 1 X 15 (SEATED) + 0 (STANDING) 9) 10) 11) Region: DURBAN CENTRAL FROM DURBAN TO EAST LONDON DIRECT AND RETURN. 12.1 DURBAN TO REDHILL VIA ALICE STREET, RUSSEL STREET, UMGENI ROAD 12.2 12.3 DURBAN TO REDHILL VIA ALICE STREET, RUSSEL STREET, UMGENI ROAD FROM THEATRE LANE, RANK NO.82 WEST STREET LEFT INTO RUSSELL STREET RIGHT INTO ALICE 12.4 STREET, LEFT INTO ALBERT STREET INTO UMGENI ROAD, INTO NORTH COAST ROAD RIGHT INTO OLD NORTH COAST ROAD TO RED HILL POST OFFICE PICK UP AND DROP OFF AND RETURN ALONG NORTH COAST ROAD, UMNGENI ROAD, SOLDIERS WAY RIGHT INTO QUEEN STREET RIGHT INTO RUSSELL STREET, LEFT INTO LEOPOLD STREET, RIGHT TO WARWICK AVENUE, RIGHT INTO ALICE STREET, RIGHT INTO MARKET ROAD, LEFT INTO WEST STREET, LEFT INTO BROOK STREET, RIGHT INTO THEATRE LANE AND PROCEED TO THE RANK 82.CONDITIONS: 1. PASSENGERS MAY BE PICKED UP AND/OR SET DOWN ONLY AT DESIGNATED TAXI RANKS OR TAXI STOPS, WHICH SHALL EXCLUDE BUS STOPS.2. ENTRY OR RANKING ON PRIVATE PROPERTY IS NOT PERMITTED WITHOUT THE WRITTEN PERMISSION OF THE LANDLORD, COPY OF WHICH MUST BE SUPPLIED TO THE BOARD.3. WITHOUT HAVING ENTERED INTO AN AGREEMENT WITH OTHER OPERATORS ON A COMMON ROUTE, AS CONTEMPLATED BY SECTION 88 (2) (B) OF ACT 22 OF 2000, THE PICKING UP OR SETTING OF PASSENGERS ON SUCH ROUTE IS NOT PERMITTED. A COPY OF SUCH AGREEMENT MUST BE SUPPLIED TO THE BOARD. 4. AT RANKS, WHETHER ON -STREET OR ON-STREET, ONLY THE TAXIS THAT CAN BE ACCOMODATED IN THE DEMARCATED AREA MAY OCCUPY THE RANK. EXCESS VEHICLES MUST HOLD ELSEWHERE AT DESIGNATED HOLDING AREAS. 12.5 FROM THEATRE LANE, RANK NO. 82 WEST STREET, LEFT INTO RUSSELL STREET, RIGHT INTO ALICE STREET, LEFT INTO ALBERT STREET INTO UMGENI ROAD, NO PICKING UP OF PASSENGERS, INTO NORTH COAST ROAD, RIGHT INTO OLD NORTH COAST ROAD TO RED HILL POST OFFICE, NO PICKING UP OF PASSENGERS AND RETURN ALONG NORTH COAST ROAD, UMGENI ROAD, SOLDIERS WAY, RIGHT INTO QUEEN STREET, RIGHT INTO RUSSELL STREET, LEFT INTO LEOPOLD STREET, RIGHT INTO WARWICK AVENUE, RIGHT INTO ALICE STREET, RIGHT INTO MARKET ROAD, LEFT INTO WEST STREET, LEFT INTO BROOK STREET, RIGHT INTO THEATRE LANE AND PROCEED TO RANK 82. 12.6 FROM THEATRE LANE (RANK 82)INTO DR PIXLEY KA SEME STREET(WEST STREET) THEN LEFT INTO JOSEPH NDULI STREET (RUSSEL STREET). PROCEED ALONG JOSEPH NDULI STREET THEN LEFT INTO JULIUS NYERERE AVE (WARWICK AVE)THEN LEFT INTO MARKET ROAD. RIGHT INTO KHUZIMPI SHEZI ROAD (WILLIAMS ROAD). TURN INTO TOMATO HALL TO PICK UP PASSENGERS. FROM TOMATO HALL IN MARKET ROAD TURN LEFT INTO DR PIXLEY KA SEME ROAD. TURN RIGHT INTO KHUZIMPI SHEZI ROAD. AT THE SECOND SET OF ROBOTS TURN RIGHT AND PROCEED TOWARDS MARGARET MNCADI AVENUE. AT THE ROBOTS UNDER THE M4 SOUTHERN FREEWAY TURN RIGHT INTO MAYDON ROAD. PROCEED ALONG THIS ROAD AND AT THE SPLIT JUNCTION PROCEED ALONG JOHNSTONE ROAD AND TURN RIGHT INTO CRABTREE ROAD. PROCEED ALONG THIS ROAD AND AT THE INTERSECTION OF SOUTH COAST ROAD A ND SOLOMON MAHLANGU DRIVE TURN RIGHT AND RETURN.

		transport Department: Transport Province of KwaZulu-Nata l		GAZETTE LGKZNG12-2018-JUL REGION: ALL
12.7	THEATRE	LANE TO SETTLERS'S NUR	SES HOME (HUTCHINISON ROAD).	
	JOSEPH I JULIUS N ROAD(WI MARKET RIGHT IN PROCEEL TURNS IN INTO DIR SETGTLE ROAD TU SPLITS IN PROCEEL PROCEEL BRIDGES AND TUR QUEEN S THE SET MARKET SET OF R	NDULI STREET (RUSSELSTF YERERE AVE(WARWICK AVI LLIAMS ROAD).TURN INTO T ROAD TURN LEFT INTO DR TO KHUZIMPI SHEZI ROAD. D ALONG THIS ROAD AND TI ITO HILLIER ROAD. AT THE K UYS STREET. PROCEED A R'S NURSES HOME. AT THIS RN LEFT AT THE ROBOTS IN TO TWO FURTHER DOWN.T D ALONG MAGWAZA MAPHA D ALONG MAGWAZA MAPHA D ALONG JULIUS NYERERE ,TURN RIGHT INTO JOHANN N RIGHT INTO SOLDIERS W. TREET. PROCEED ALONG G OF ROBOTS TURN LEFT INT ROAD.AT THE SET OF ROBG COBOTS, TURN LEFT AND BA		STREET THEN LEFT INTO HT INTO KHUZIMPI SHEZI S.FROM TOMATO HALL IN F SET OF ROBOTS, TURN D INTO SYDENY ROAD . MOND ROAD WHICH ROAD.THEN TURN RIGHT HUTCHINSON ROAD INTO S YOU GO DOWN HILLIER MBILO ROAD WHICH STREET) ROUTE AND VE (WARWICK AVE) R THE FREEWAY DHANNES NKOSI STREET ND TURN RIGHT INTO IOSEPH NDULI STREET. AT DNG THIS ROAD INTO
12.8	FROM TH	EATRE LANE TO S.J SMITH	HOSTEL (WEMA).	
	JOSEPH I JULIUS N ROAD (W FROM TO TURN RIC LEFT INT SWALES ROAD.PR COAST R MAKE A L	NDULI STREET (RUSSEL STR YERERE AVE (WARWICK AV ARWICK ROAD) TURN INTO MATO HALL IN MARKET RO GHT INTO KHUZIMPI SHEZI F O SARNIA ROAD.PROCEED DRIVE M7E).AT THE FIRST S OCEED ALONG SOUTH COA OAD YOU'LL COME TO AN E J TURN AND RETURN BACK.		STREET THEN LEFT INTO HT INTO KHUZIMPI SHEZI RS. E ROAD.AT THE ROBOTS O SYDNEY ROAD. TURN MAHLANGU DRIVE(EDWIN TH COAST MOBENI.ALONG SOUTH
12.9	THEATRE	E LANE TO UMHLATHUZANA		
	JOSEPH I JULIUS N ROAD (W FROM TO ALONG T RIGT INTO TAKE THE MAHLANO ALONG S INTERSEO SOUTH C ALONG T ROAD AN INDUSTR PASSENO	NDULI STREET (RUSSEL STI YERERE AVE (WARWICK AV ILLIAMS ROAD) TURN INTO MATO HALL IN MARKET RO. HIS ROAD AND TURN RIGHT O THE CHIEF ALBERT LUTH E SOLOMON MAHLANGU DR GU DRIVE (M7W). AT THE SI OUTH COAST ROAD INTO C CTION OF SOUTH COAST RO OAST ROAD AND TURN LEF HIS ROAD WHICH TURNS IN D TURN LEFT INTO HARDEN IAL AREA. THE ROAD WINDS GERS AT CO, POUND ROAD	O DR PIXLEY KA SEME STREET (WET ST REET) PROCEED ALONG JOSEPH NDULI 'E). THEN LEFT INTO MARKET ROAD RIC TOMATO HALL TO PICK UP PASSENGER AD TURN LEFT IN TO DR PIXLEY KA SEM 'INTO PARK STREET. PROCEED ALONG JLI SOUTHERN FREEWAY (M4) PROCEE IVE OFF RAMP. PROCEED ALONG THIS ET OF ROBOTS TURN LEFT INTO SOUTH LAIRWOOD. WHEN IN CLAIRWOOD MAK DAD AND BLAMEY ROAD AND TURN BAC T INTO SEAWARD ROAD. PICK UP PASS TO UMHLATUZANA ROAD. PROCEED AL N ROAD. PROCEED ALONG THIS ROAD II S BACK INTO UMHLATHUZANA ROAD. P AND RETURN TO CONTINUE ALONG THI DAD MAKE A U TURN AND RETURN BACK	STREET THEN LEFT INTO GHT INTO KHUZIMPI SHEZI S. IE ROAD. PROCEED PARK STREET AND TURN D ALONG THIS ROAD AND ROUTE TO JOIN SOLOMON COAST ROAD. PROCEED EA U TURN AT THE K. PROCEED ALONG SENGERS AND PROCEED ONG UMHLATHUZANA NTO THE SEAVIEW ROCEED TO DROP OFF S ROUTE TOWARDS

		transport Department: Transport Province of KwaZulu-Natal		GAZETTE LGKZNG12-2018-JUL REGION: ALL
1)	Application N	lumber: APP0098457	2)	Gazette Number: LGKZNG12-2018-JUL
3)	Applicant: TE ID NO. 57082 Association:		4)	Applicant Address: 16 AZURITE PLACE COPESVILLE PMB 3201
5)	Existing Licence Holder: NOT APPLICABLE ID NO. NOT APPLICABLE			Existing Licence Holder Address: NOT APPLICABLE
7)	Type of appli	cation: NEW OPERATING LICENCE	8)	Operating Licence Number: NOTAVAILABLE
9)	Vehicle Type	: OTHER	10)	1 X 15 (SEATED) + 0 (STANDING)
11)	Region: UMO	GUNGUNDLOVU		
12.1	WOODER TURN RIG JOIN CRC AREA TO ROAD WH BY THE S THROUGH NO.A502 / THE LAST OFF BY T BACK TO SAME RO	STONE ROAD, AFTER THAT TURN LEFT GHT TO BHOMBASTIC ROAD AND PICK UF OCUS ROAD ON THE RIGHT HAND SIDE I PICK UP AT NO.257, NO.262 AND NO.277 IERE ORIENT PRIMARY SCHOOL IS AND CHOOL GATE. THEN I TURN ACK DRIVIN H TO COPESVILLE ROAD AND TURN RIGH AND A296 ALL FROM SWAPO AREA. FRC ONE THAT TAKES US STRAIGHT TO CO HE SCHOOL GATE AND PARK THE VEHIC	FO ALA P AT NO PICK UI FROM I STOP G FOR TTO J M THE PESVIL LE TILI	IOIN MATHAYINI MAIN ROAD AND PICK UP AT R I TURN LEFT TO JOIN THOKOZA ROAD AS LE PRIMARY SCHOOL WHERE I DROP THEM L 14:00PM. I PICK THEM UP AND DRIVE THEM BY ONE BY THEIR HOME GATES USING THE

This gazette is also available free online at www.gpwonline.co.za

2			transport Department: Transport Province of Kwa	Zulu-Natal			GAZETTE LGKZNG12-2018-JUL REGION: ALL
1)	Ар	plication N	lumber: APP0098	486	2)	Gazette Number: LG	KZNG12-2018-JUL
3)	ID As	NO. 73050	INNERCITY CIRC	LE MINIBUS	4)	Applicant Address: 8 CHELMSFORD CR CHELMSFORD HEIG TONGAAT 4399	_
5)	5) Existing Licence Holder: P RAMADU ID NO. 7912205158081		6)	Existing Licence Ho 26 SAMBALPUR RO/ MEREBANK KWA-ZULU NATAL 4001			
7)	Ту	pe of appli	cation: NORMAL	TRANSFER	8)	Operating Licence N LGKZN1303000161	umber:
9)	Ve	hicle Type	: MINIBUS		10)	1 X 13 (SEATED) + 0	(STANDING)
11)	Re	gion: DUR	BAN CENTRAL				
12.1	1	IN POINT ALONG AL INTO SOM	ROAD AT FISHER LICE STREET, INT ITSEU ROAD, RIG	STREET OR TO RAN O OLD FORT ROAD, I OHT INTO BRICKHILL F	K 44C INT LEFT INTC ROAD/PLA	O POINT ROAD AT SO MRR AVENUE OR S YFAIR ROAD, RIGHT	RNER TO RANK NO. 44D DUTHAMPTON STREET. STANGER STREET, RIGHT INTO OLD FORT ROAD, DAD AT FISHER STREET
				IC ONTO POINT ROAD			AD AT FISHER STREET
				SIDE OF LEOPOLD STI OR TO RANK 44C INT			TO RANK 44D INTO POINT TON STREET.
							O RANK 44D ON POINT OUTHAMPTON STREET.
		OR					
		RIGHT INT ROAD, LE	TO SOMTSEU RO FT INTO BRICKHI		ΚΗΙLL ROAD, ΙΝ	AD/PLAYFAIR RÓAD, NTO RANK 44D ON PO	RIGHT INTO OLD FORT

		transport Department: Transport Province of KwaZulu-Natal	GAZETTE LGKZNG12-2018-JUL REGION: ALL
12.2	LEFT INTO	NK 44D IN POINT ROAD AT FISHER STREET TO RANKS 44A AND 44B, O PINE STREET, RIGHT INTO RUSSELL STREET, LEFT INTO LEOPOLD POLD_STREET	
	OR		
		IONGATE ROAD, RIGHT INTO WARWICK AVENUE, INTO CENTENARY I FT INTO ALICE STREET, TO RANK 44B ON SOUTH EAST CORNER OF ROAD.	
	STREET,	OINT ROAD, INTO BRICKHILL ROAD, LEFT INTO SOMTSEU ROAD, LEF INTO PRINCE ALFRED STREET, RIGHT INTO ORDINANCE ROAD INTO A ON LEOPOLD STREET.	
	OR		
		MTSUE ROAD LEFT INTO NMR AVENUE INTO WALNUT ROAD RIGHT I POLD STREET – TO RANK 44A ON LEOPOLD STREET NEAR BEREA S	
	OR		
	SYDENHA	STREET, RIGHT INTO WARWICK AVENUE, INTO CENTENARY ROAD, AM ROAD BACK INTO CENTENARY ROAD, INTO MARKET ROAD, LEFT 3 ON SOUTH EAST CORNER OF ALICE STREET AND MARKET ROAD.	
	ALONG PO STREET,	NK 44C IN POINT ROAD AT SOUTHAMPTON STREET TO RANKS 44A A OINT ROAD, INTO SHEPSTONE STREET, RIGHT INTO BELL STREET, L INTO GILLESPIE STREET, LEFT INTO WEST STREET - INTO FAREWEL REET, RIGHT INTO WARWICK AVENUE.	EFT INTO PRINCE
	OR		
		TO POINT ROAD, INTO BRICKHILL ROAD, LEFT INTO SOMTSEU ROAD INTO PRINCE ALFRED STREET.	, LEFT INTO - STANGER
	OR		
		NUE INTO WALNUT ROAD – RIGHT INTO ORDINANCE ROAD, INTO LE A ON LEOPOLD STREET NEAR BEREA STATION.	OPOLD STREET - TO
	OR		
	BACK INT	TO WARWICK AVENUE, INTO CENTENARY ROAD, TURN RIGHT BEFOR O CENTENARY ROAD, INTO MARKET ROAD, LEFT INTO ALICE STREE AST CORNER OF ALICE STREET AND MARKET ROAD.	
	OR		
	LEFT INTO	OINT ROAD, INTO SHEPSTONE STREET INTO MAZZEPA STREET, RIG O POINT ROAD, LEFT INTO PINE STREET, RIGHT INTO RUSSELL STRE FO RANK 44A ON LEOPOLD STREET NEAR BEREA STATION -	
	OR		
	INTO CEN EAST COI	TO WARWICK AVENUE, INTO CENTENARY ROAD, "U"TURN BEFORE S ITENARY ROAD, INTO MARKET ROAD, LEFT INTO ALICE STREET, TO RNER OF ALICE STREET AND MARKET ROAD. ENGERS TO BE PICKED UP/DROPPED OFF ALONG THE ROUTE, ONLY D	RANK 44B ON SOUTH
12.3		NER CITY CIRCLE TAXI RANK TO POINT WITHIN THE PROVINCE OF KZ ING DOWN OF PASSENGERS EN ROUTE	IN ONLY. NO PICKING UP

		transport Department: Transport Province of KwaZulu-Natal		GAZETTE LGKZNG12-2018-JUL REGION: ALL	
1)	Application	Number: APP0098763	2)	Gazette Number: LGKZNG12-2018-JUL	
3)	Applicant: LS ID NO. 77010 Association:		4)	Applicant Address: 17 THOLE STREET NEW GERMANY 3610	
5)	Existing Lice NGUBANE ID NO. 77040	ence Holder: LINDELIHLE VELENKOSINI 075361089	6)	Existing Licence Holder Address: 2 ZINNIE ROAD WYEBANK DURBAN KWA-ZULU NATAL 3610	
7)	Type of appl	ication: NORMAL TRANSFER	8)	Operating Licence Number: LGKZN1303000071	
9)	Vehicle Type	: MINIBUS	10)	1 X 15 (SEATED) + 0 (STANDING)	
11)	Region: DUF	RBAN CENTRAL			
12.1	2.1 FROM APPROVED TAXI RANK IN PINE STREET (RANK 115) TURN LEFT INTO GARDNER STREET, TUR INTO SMITH STREET, PICK UP AND DROP OFF ALONG SMITH STREET, THEN TURN RIGHT INTO FIELD STREET, PICK UP ALL COMMUTERS INTENDED TO BE CONVEYED TO KWAMASHU TAXI RANK, TEACHERS CENTRE, DURBAN RAILWAY STATION, GAME CITY AND ALL THE WAY TO MORNINGSIDE AND BEREA AREAS. THEN PROCEED INTO ALBERT STREET PROCEED INTO (R102) UMNGENI ROAD, PICK UP AND DROP OFF AT DURBAN RAILWAY STATION, PICK UP AND DROP OFF, THEN TURN LEFT INTO KENT ROAD, PICK UP DROP AT GAME CITY PROCEED INTO FIRST AVENUE, THEN MITCHELL CIRCLE, PROCEED INTO FLORIDA ROAD. PICK UP AND DROP OFF EN-ROUTE, THEN TURN LEFT INTO MUSGRAVE CENTRE, PROCEED AND TURN LEFT INTO (M13) BEREA ROAD NORTH PICK UP AND DROP OFF. THEN TURN LEFT INTO (M13) DROP OFF, TURN LEFT INTO WEST STREET ONLY DROPPING OFF, TURN LEFT INTO ALIWAL STREET THEN LEFT INTO PINE STREET TAXI RANK				
12.2	FROM AP INTO SMI CONVEY THE WAY INTO (R10 DROP-OF LEFT INT MITCHEL INTO MUS THEN PR RIGHT IN DROPPIN	TH STREET THEN RIGHT INTO FIELD STRE TO KWAMASHU RANK, TEACHERS CENTR TO MORNINGSIDE AND BEREA AREAS TH 02) UMGENI ROAD PICK-UP AND DROP-OF F THEN TURN O KENT ROAD PICK-UP AND DROP-OFF AT L CIRCLE PROCEED INTO FLORIDA PICK-U SGRAVE ROAD PICK-UP AND DROP-OFF AI OCEED AND TURN LEFT INTO (M13)BEREA TO BOTANIC GARDENS AND ALONG BERE	N LEF E, DUF E, DUF IEN PF F AT I THE (IP ANE LONG A ROAL A ROA	GAME CITY PROCEED INTO 1ST AVE THEN D DROP-OFF EN ROUTE THEN TURN LEFT	



transport

Department: Transport **Province of KwaZulu-Natal** GAZETTE LGKZNG12-2018-JUL REGION: ALL

12.3 1 CITY TO TOLLGATE (GLENWOOD & BEREA) FROM TAXI RANK 115 IN PINE STREET, TURN LEFT INTO GARDINER STREET, THEN TURN RIGHT INTO SMITH STREET TO PICK UP, THEN LEFT TO SYDNEY ROAD, PICK UP AND DROP OFF, THEN RIGHT INTO (M11) MOORE ROAD, PICK UP AND DROP OFF, THEN TURN LEFT INTO BRAND ROAD, PICK UP AND DROP OFF AT DAVENPORT CENTRE. THEN PROCEED AND TURN RIGHT INTO MCDONALD ROAD. THEN TURN RIGHT INTO CHELMSFORD ROAD, PICK UP AND DROP OFF, THEN TURN LEFT INTO CLARK ROAD, PICK UP AND DROP OFF, THEN TURN LEFT INTO SOUTH RIDGE ROAD (ENTRY OR RANKING ON PRIVATE PROPERTY IS NOT PERMITTED WITHOUT THE WRITTEN PERMISSION OF THE LANDLORD, A COPY OF WHICH MUST BE SUPPLIED TO BOARD), TURN RIGTH INTO ENTABENI HOSPITAL TO PICK UP AND DROP OFF FROM ENTABENI HOSPITAL (ENTRY OR RANKING ON PRIVATE PROPERTY IS NOT PERMITTED WITHOUT THE WRITTEN PERMISSION OF THE LANDLORD, A COPY OF WHICH MUST BE SUPPLIED TO THE BOARD), TURN LEFT INTO SOUTH RIDGE ROAD, RIGHT INTO CLARK ROAD, LEFT INTO CHELMSFORD ROAD, RIGHT INTO MOORE ROAD, LEFT INTO UMBILO ROAD, RIGHT INTO BEREA ROAD, PROCEED TO AND ALONG WEST STREET, OFF-LOADING ONLY, TURN LEFT INTO ALIWAL STREET, LEFT INTO PINE STREET INTO TAXI RANK 115 .4.1.1. ALTERNATIVE RETURN ROUTEFROM ENTABENI HOSPITAL PICK UP AND TURN LEFT INTO SOUTH RIDGE ROAD, TURN RIGHT INTO CLARK ROAD, TURN RIGHT INTO CHELMSFORD ROAD, TO PICK UP AT ST AUGUSTINE HOSPITAL AND EN-ROUTE TURN LEFT INTO MCDONALD ROAD, PICK UP AND DROP OFF, TURN LEFT INTO BRAND ROAD TO PICK UP AND DROP OFF AT DAVENPORT CENTRE, TURN RIGHT INTO MOORE ROAD, PICK UP AND DROP OFF, LEFT INTO UMBILO ROAD, RIGHT INTO BEREA ROAD, PROCEED TO WEST STREET, OFF-LOADING ONLY, TURN LEFT INTO ALIWAL STREET, LEFT INTO PINE STREET TO TAXI RANK 115."4.2CITY TO TOLLGATE (GLENWOOD & BEREA): "ALTERNATIVEFROM APPROVED TAXI RANK 115 IN PINE STREET PROCEED TILL MOORE AS PER ROUTE 4.1 THEN PROCEED ALONG MOORE ROAD, PICK UP AND DROP OFF AT BUXTON CENTRE (GLENWOOD VILLAGE) THEN TURN LEFT INTO CHELMSFORD ROAD, PICK UP AND DROP OFF AT ST AUGUSTINE HOSPITAL, THEN TURN RIGHT INTO CLARK ROAD LEFT INTO SOUTH RIDGE ROAD, RIGHT INTO ENTABENI HOSPITAL TO PICK UP AND DROP OFF FROM ENTABENI HOSPITAL AND PROCEED AS PER ROUTE 4.1. ALL THE WAY TO UMBILO ROAD, PICK UP AND DROP OFF, TURN RIGHT INTO BEREA ROAD, PROCEED TO WEST STREET, OFF-LOADING ONLY, LEFT INTO ALIWAL STREET, TURN LEFT INTO PINE STREET AND PROCEED TO RANK 115. 12.4 INTER-CITY TO MUSGRAVE (BEREA & MORNINGSIDE): FROM APPROVED TAXI RANK IN PINE STREET TURN LEFT INTO GARDINER STREET TURN RIGHT INTO SMITH STREET PICK UP ALONG SMITH STREET ALL COMMUTERS INTENDED TO BE CONVEY TO BEREA ROAD AND BEREA CENTRE THEN PROCEED TO (M13) BEREA ROAD PICK UP AND DROP-OFF ALONG BEREA ROAD THEN TURN RIGHT INTO ESSENWOOD ROAD PICK UP AND DROP-OFF AT MUSGRAVE CENTRE, PICK- UP AND DROP -OFF AND PROCEED THEN TURN RIGHT INTO ST THOMAS ROAD PICK-UP AND DROP-OFF THEN TURN LEFT INTO MUSGRAVE ROAD AND PROCEED AND THEN PICK-UP AND DROP-OFF ALONG THE WAY TILL MITCHELL PARK THEN TURN RIGHT INTO FLORIDA ROAD PICK-UP AND DROP DROP-OFF AND PROCEED INTO WINDERMERE ROAD, MITCHELL CIRCLE AND PICK-UP AND DROP-OFF THEN LEFT INTO 1ST AVE THEN LEFT INTO KENT ROAD, PICK-UP AND DROP-OFF AT GAME CITY THEN TURN RIGHT INTO (R102)UMGENI ROAD PICK-UP AND DROP-OFF ALL COMMUTERS INTENDED TO BE CONVEY INTO CITY CENTRE, TEACHERS CENTRE, KWAMASHU-RANK. NEWLANDS EAST TAXI RANK, WENTWORTH TAXI RANK AND THE WORKSHOP, PROCEED INTO SOLDIERS WAY THEN PROCEED INTO GARDINER STREET THEN TURN LEFT INTO WEST STREET DROP-OFF ONLY AND TURN LEFT INTO ALIWAL STREET THEN LEFT INTO PINE STREET WHERE THE STARTING POINT IS SITUATED, RANK 115. 12.5 FROM APPROVED TAXI RANK IN PINE STREET TURN LEFT INTO GARDINER STREET THEN TURN RIGHT INTO SMITH STREET THEN TURN RIGHT INTO FIELD STREET PICK-UP ALL COMMUTERS INTENDED TO BE CONVEY TO KWAMASHU TAXI RANK, TEACHERS CENTRE, STANDARD BANK, NATAL NEWSPAPERS. GAME CITY WINDERMERE CENTRE AND MORNINGSIDE AREA, THEN PROCEED INTO ALBERT STREET

GAME CITY WINDERMERE CENTRE AND MORNINGSIDE AREA, THEN PROCEED INTO ALBERT STREET THEN PROCEED INTO 1ST AVE PICK-UP AND DROP-OFF PROCEED TO MITCHEL CIRCLE RIGHT INTO BURMAN DRIVE PROCEED INTO ST.MATHIAS ROAD PICK-UP AND DROP-OFF THEN TURN LEFT INTO (R102) UMGENI ROAD THEN TURN LEFT INTO SALISBURY ROAD THEN RIGHT INTO ST.MATHIAS ROAD AND BURMAN DRIVE LEFT GOODWILL DRIVE THEN TURN RIGHT INTO TREMATON. DRIVE PICK-UP AND DROP-OFF THEN TURN RIGHT INTO BURMAN DRIVE TO KENSINGTON HEIGHTS PICK-UP AND DROP-OFF THEN TURN LEFT INTO NORTH RIDGE ROAD THEN TURN LEFT INTO VALLEY VIEW ROAD AND TURN LEFT INTO TREMATON DRIVE PROCEED ALONG THE SAME ROUTE BACK TO CITY TILL EPSOM ROAD THEN PROCEED ACCORDING TO ROUTE(1) TO CITY CENTRE, PINE STREET TAXI RANK 115.

			transport Department: Transport Province of KwaZulu-Natal			GAZETTE LGKZNG12-2018-JUL REGION: ALL
1)	Ар	plication N	Number: APP0098780	2)	Gazette Number: LG	KZNG12-2018-JUL
3)	ID As	NO. 63041	BHAMSHELA-APPELSBOSCH TAXI	4)	Applicant Address: P.O. BOX 96 OZWATHINI KWAZULU-NATAL	
					3242	
5)			nce Holder: NOT APPLICABLE APPLICABLE	6)	Existing Licence Hol NOT APPLICABLE	der Address:
7)	Ту	pe of appli	cation: NEW OPERATING LICENCE	8)	Operating Licence N	umber: LKNKZN0114082
9)	Ve	hicle Type	: MINIBUS	10)	1 X 15 (SEATED) + 0	(STANDING)
11)	Re	gion: UMG	GUNGUNDLOVU			
12.1		BHAMSHE (DESTINA (RETURN)	ELA - PIETERMARITZBURG (VIA WARTBURG ELA (KPX0074)VIA: D160, MR25, P424, GREY TION): PIETERMARITZ STREET RANK NO.2) FROM (ORIGIN): PIETERMARITZ STREET I ARITZ, RITIEF, CHURCH, GREYTOWN, MR6).	TOW PATC RANK	N, CHURCH, EAST, PI ON TO GINMAN (KPC0 NO.2 - PATON TO GIN	ETERMARITZ TÒ 047) OUTBOUND NMAN (KPC0047) VIA:
12.2		ROUTE: D	FROM BHAMSHELA (KPX0074)TO WARTBU 1620,MR25 ND FROM WARTBURG RANK NO.2- OFF RO			, , , , , , , , , , , , , , , , , , ,
			IR25, D1620.			
12.3		P342. OUTBOUN	FROM BHAMSHELA (KPX0074) TO DALTON ND FROM DALTON RANK NO.2 (KPX0052) To			
		MR25, D16				
12.4		MR25, P63 (DESTINA	ELA - GREYTOWN INBOUND FROM BHAMSI 3, P156, P342, P156, P342, P159, (MR6) OUT TION): BHAMSHELA ROUTE: (MR6), P159, F	BOUN 2342, I	D FROM (ORIGIN): G P156, P63, MR25, D16	REYTOWN TO 20.
12.5			ELA - TONGAAT INBOUND FROM BHAMSHE IBOUND FROM TONGAAT TO BHAMSHELA			
12.6		INBOUND D1620, MF OUTBOUN	ELA - DURBAN FROM BHAMSHELA (KPX0074) TO DURBAI R25, (P2-2,P426,N2) ND FROM DURBAN TO BHAMSHELA (KPX0) TE ROUTINGS		ROUTE: (N2,P426,P2-2), MR25, D1620

			transpo Department: Transport Province of K				GAZETTE LGKZNG12-2018-JUL REGION: ALL
1)	Appli	cation N	lumber: APP00	98918	2)	Gazette Number: LG	KZNG12-2018-JUL
3)	ID NO Asso). 64032		IA UTD TAXI OWNERS	4)	Applicant Address: 1139 KWA-MAKHUTH P O AMANZIMTOTI KWA-ZULU NATAL	HA
5)			nce Holder: RN 95374083	1 NGUBO	6)	4126 Existing Licence Ho P O BOX 11462 UMZINTO KWAZULU NATAL KWA-ZULU NATAL 4200	lder Address:
7)			cation: DECEA	SED TRANSFER AND N	EW 8)	Operating Licence N	umber: LKNKZN0126888
9)	Vehic	le Type	: MINIBUS		10)	1 X 15 (SEATED) + 0	(STANDING)
11)	Regio	on: NINC	GIZMU 1				
12.1	RI SI K\ TU SO LE	GHT TO FISO SL WAMAKI JRN RIG CHOOL, EFT INTO) SECTION 9,10 JPERMARKET HUTHA SPORT GHT USING SON ZUZUMQHUEL O OLD MAIN RC	,11 TURN LEFT TO KWA TO KWAMAKHUTHA CC S GROUND PROCEED T I/PUKANE ROAD TO TIC	MAKHUTH MPREHEN O SECTIO XIDE, EZIN ING EKUH ROAD ANI	IA COMPREHENSIVE ISIVE HIGH SCHOOL N 19,20,21,22,23 PAS MBOKODWENI PASSI LENGI HOSPITAL, OR D PROCEED TO THE	SING GOSPEL CHURCH NG KUSAKUSA PRIMARY IENT PRIMARY SCHOOL
12.2	SI TI	JPERMA OXIDE,	ARKET THEN T EKHLENGENI F	IANGWENI TURN RIGH JRN RIGHT M35, PASSI IOSPITAL, ORIENT PRIN K DIRECT AND RETURN	NG KWAM MARY SCH	AKHUTHA CEMETERY	
12.3	(M LE	135), TUI EFT TO L	RN TO AMANZI	AXI RANK, MTHAMBO F MTOTI ROAD TURN LEF FE DRIVE TO INDUSTRI, SE.	T TO M37	PROCEED TO MOSS	KOLNICK ROAD TURN

			transport Department: Transport Province of KwaZulu-Natal			GAZETTE LGKZNG12-2018-JUL REGION: ALL
1)	Ар	plication N	Number: APP0098964	2)	Gazette Number: LG	KZNG12-2018-JUL
3)	ID As	plicant: M NO. 64032 sociation: SOCIATIO	10422085 KWAMAKHUTHA UTD TAXI OWNERS	4)	Applicant Address: 1139 KWA-MAKHUTH P O AMANZIMTOTI KWA-ZULU NATAL 4126	IA
5)		isting Lice NO. 57120	ence Holder: RM NGUBO 95374083	6)	Existing Licence Hol P O BOX 11462 UMZINTO KWAZULU NATAL KWA-ZULU NATAL 4200	der Address:
7)		pe of appl i PERATING	ication: DECEASED TRANSFER AND NEW LICENCE	8)	Operating Licence N	umber: LKNKZN0114940
9)	Ve	hicle Type	: MINIBUS	10)	1 X 15 (SEATED) + 0	(STANDING)
11)	Re	gion: NINC	GIZMU 1			
12.1		RIGHT TC SIFISO SL KWAMAKI TURN RIG SCHOOL, LEFT INTO	VAMAKHUTHA TAXI RANK MTHAMBO ROA) SECTION 9,10,11 TURN LEFT TO KWAMAI JPERMARKET TO KWAMAKHUTHA COMPI HUTHA SPORTS GROUND PROCEED TO S GHT USING SOMPUKANE ROAD TO TIOXID ZUZUMQHUELE HIGH SCHOOL, PASSING O OLD MAIN ROAD, LEFT INTO PARDY RO/ IPINGO, AND RETURN ALONG THE SAME F	KHUTH REHEN ECTIO E, EZII EKUH AD ANI	IA COMPREHENSIVE ISIVE HIGH SCHOOL I IN 19,20,21,22,23 PASS MBOKODWENI PASSIN LENGI HOSPITAL, OR D PROCEED TO THE 1	HIGH SCHOOL PASSING PASSING SING GOSPEL CHURCH NG KUSAKUSA PRIMARY IENT PRIMARY SCHOOL
12.2	2	SUPERMA TIOXIDE,	ADE ROAD EZIMANGWENI TURN RIGHT TC ARKET THEN TURN RIGHT M35, PASSING I EKHLENGENI HOSPITAL, ORIENT PRIMAR OAD TAXI RANK DIRECT AND RETURN.	KWAM	AKHUTHA CEMETERY	′, KWAMBONWA,
12.3	1	(M35), TU LEFT TO I	/AMAKHUTHA TAXI RANK, MTHAMBO ROA RN TO AMANZIMTOTI ROAD TURN LEFT T(LAVENDER GATE DRIVE TO INDUSTRIAL F UTE IN REVERSE.	O M37	PROCEED TO MOSS	KOLNICK ROAD TURN
12.4		FROM KW	/AMAKHUTHA TO DURBAN VIA ABOURTOV	VN.		
		COLLEGE RIGHT, P/ LEFT TO THE BRID PASS KIN THE TAXI RIGHT IN INTO JAC INTO WAF STREET,	REGISTERED TAXI RANK IN KWAMAKHUTH ON THE LEFT, PASS KWAMAKHUTHA CLI ASS KWAMAKHUTHA SERVICE STATION O JOIN M37 PASS SOUTHGATE INDUSTRIAL IGE PASS MOSSKOLNIK ON RAMP, TURN I GSWAY HOSPITAL) TURN LEFT IN TO OPF RANK IN ABOURTOWN. FROM ABOURTOV TO DICKENS ROAD, TURN LEFT INTO M4 F OBS OFF RAMP (DROP ONLY) BACK TO FF RWICK AVENUE, RIGHT INTO ALICE STREE RIGHT INTO RUSSEL STREET, LEFT INTO NO: 108 AND RETURN USING THE SAME A	NICON AREA, LEFT T PENHE WN MA REEW ET, RIG ALEXA	I THE RIGHT, PASS K LEFT, TURN RIGHT IN PROCEED TO CROSS O JOIN KINGSWAY RO IMER ROAD AND PRO LL TURN LEFT INTO A (AYNORTH BOUND, PI AY, TURN LEFT INTO IN GHT INTO GREY STRE NDRA STREET, AND I	WASHABALALA ON THE NTO MASON ROADTURN S THE FREEWAY OVER OAD, (PROCEED TO OCEED STRAIGHT INTO ABOUR ROAD, TURN ROCEED AND TURN LEFT MOORE ROAD, RIGHT ET, RIGHT INTO SMITH

PROVINSIALE KOERANT, 19 JULIE 2018

		transport Department: Transport Province of KwaZulu-Natal		GAZETTE LGKZNG12-2018-JUL REGION: ALL
12.5	FROM K	WAMAKHUTHA TO ISIPINGO VIA AR	BOURTOWN.	
	ON THE L SOMPUK THE FULI PASSING KYNOCH INTO OPP AND PRC ROAD TC (GRANTS TO PROS LEFT, TU RANK NC PROSPEC	APPROVED TAXI RANK IN KWAMA EFT PASS KWAMAKHUTHA CLINIC ANE ROAD, PASS KWAMAKHUTHA GOSPEL CHURCH (KWAMAKHUTHA ZUZUMQHELE HIGH SCHOOL ON ROAD, PASS SIYADUMA DEPOT ON PENHEIMER, PASS EZIMBOKODWE ICEED TO TAXI RANK IN ARBOUR T JOIN OPPENHEIMER ROAD, PASS), ON THE LEFT, CROSS OVER THE PECTOON ROAD, PASS DEPT OF H RN INTO ISIPINGO OLD MAIN ROAD (2610. AND RETURN USING THE SAI CTON ROAD AND PARDY ROAD ON	ON THE RIGHT, PASS KWASHAE SERVICE STATION ON THE RIGH A CEMETERY ON THE RIGHT), P HE LEFT JOIN M37, TURN RIGHT THE RIGHT, TURN LEFT INTO D NI RAILWAY STATION, TURN RIG OWN. FROM ARBOUR TOWN TA CHICKEN LICKEN ON THE RIGHT FREEWAY, TURN LEFT INTO KIN OME AFFAIRS ON THE LEFT, PA , TURN RIGHT TO PARDY ROAD ME ROUTE. NO PICKING UP OF P	BALALA, TURN LEFT INTO IT, TURN RIGHT NEXT TO PROCEED STRAIGHT TILL INTO PARKS BRIDGE INTO ICKEN ROAD, TURN RIGHT HT INTO ARBOUR ROAD, XI RANK CROSS ARBOUR T, PASS SHELL GARAGE NGS WAY ROAD, PROCEED SS TRADE CENTRE ON THE INTO KWAMAKHUTHA TAXI ASSENGERS BETWEEN
12.6	ARBOUR	TOWN TO KWA MAKHUTHA.		
	PROCEEI RIGHT IN	PPROVED TAXI IN ARBOURTOWN T D STRAIGHT, PASS WOODHOUSE U TO M37 KWAMAKHUTHA, TURN LEI RECT AND RETURN USING THE SAI	ISING M37 PROCEED STRAIGHT T TO MAIN ROAD AND PROCEEI	AND TURN TO P14, THEN
12.7	KWAMAK	KHUTHA TO ATHLONE PARK VIA AF	BOURTOWN.	
	PROCEEI RIGHT HA ROAD, PA WARNER TURN LEI TURN RIC KWAMAK	REGISTERED TAXI RANK IN KWAMA O STRAIGHT PASS WOODHOUSE G AND SIDE, TURN LEFT TO CROSS O ASSKINGSWAY HOSPITAL ON THE ROAD, TO ATHLONE PARK CENTR FT INTO LINXOUT ROAD, TURN RIG GHT INTO ABOUR ROAD AND PROC HUTHA USING THE SAME ROUTEA RK VEHICLES ACCORDING TO THE	ARAGE, PASS THE SOUTH GATE VER THE FREEWAY AND TURN I LEFT. TURN LEFT INTO KING RO/ E IN RANK 66.FROM ATHLONE P. HT INTO DICKING ROAD, CROSS EED TO TAXI RANK IN ARBOUTC PPROVEDCONDITIONS:THE APP	É INDUSTRIAL AREA ON THE LEFT INTO KINGSWAY AD TURN LEFT INTO ARK CENTRE RANK 66, OVER THE FREEWAY, OWN, TURN TO LICANTS ARE ALLOWED TO

			transport Department: Transport Province of KwaZulu-Natal		GAZET LGKZNG12-20 REGION: ALL	018-JUL
1)	Ар	plication N	Number: APP0098965	2)	Gazette Number: LGKZNG12-2018-	JUL
3)	ID As	plicant: M NO. 64032 sociation: SOCIATIO	10422085 KWAMAKHUTHA UTD TAXI OWNERS	4)	Applicant Address: 1139 KWA-MAKHUTHA P O AMANZIMTOTI KWA-ZULU NATAL 4126	
5)	Existing Licence Holder: RM NGUBO ID NO. 5712095374083		6)	Existing Licence Holder Address: P O BOX 11462 UMZINTO KWAZULU NATAL KWA-ZULU NATAL 4200		
7)		pe of appl i PERATING	ication: DECEASED TRANSFER AND NE LICENCE	EW 8)	Operating Licence Number: LKNKZ	N0114941
9)	Ve	hicle Type	: MINIBUS	10)	1 X 15 (SEATED) + 0 (STANDING)	
		gion: NINC	GIZMU 1			
12.1		RIGHT TC SIFISO SL KWAMAKI TURN RIG SCHOOL, LEFT INTO	VAMAKHUTHA TAXI RANK MTHAMBO R) SECTION 9,10,11 TURN LEFT TO KWAI JPERMARKET TO KWAMAKHUTHA COI HUTHA SPORTS GROUND PROCEED TO GHT USING SOMPUKANE ROAD TO TIO? ZUZUMQHUELE HIGH SCHOOL, PASSI O OLD MAIN ROAD, LEFT INTO PARDY I IPINGO, AND RETURN ALONG THE SAM	MAKHUTH MPREHEN O SECTIO XIDE, EZIN NG EKUH ROAD ANI	IA COMPREHENSIVE HIGH SCHOOL ISIVE HIGH SCHOOL PASSING N 19,20,21,22,23 PASSING GOSPEL MBOKODWENI PASSING KUSAKUSA LENGI HOSPITAL, ORIENT PRIMARY O PROCEED TO THE TAXI RANK IN F	PASSING CHURCH PRIMARY SCHOOL
12.2	2	SUPERMA TIOXIDE,	ADE ROAD EZIMANGWENI TURN RIGHT ARKET THEN TURN RIGHT M35, PASSIN EKHLENGENI HOSPITAL, ORIENT PRIM OAD TAXI RANK DIRECT AND RETURN.	IG KWAM	AKHUTHA CEMETERY, KWAMBONW	/A,
12.3	3	(M35), TU LEFT TO I	/AMAKHUTHA TAXI RANK, MTHAMBO R RN TO AMANZIMTOTI ROAD TURN LEF LAVENDER GATE DRIVE TO INDUSTRIA UTE IN REVERSE.	т то мзт	PROCEED TO MOSS KOLNICK ROA	D TURN
12.4	ł	FROM KW	AMAKHUTHA TO DURBAN VIA ABOUR	FOWN.		
		COLLEGE RIGHT, P/ LEFT TO THE BRID PASS KIN THE TAXI RIGHT IN INTO JAC INTO WAF STREET,	REGISTERED TAXI RANK IN KWAMAKHU ON THE LEFT, PASS KWAMAKHUTHA ASS KWAMAKHUTHA SERVICE STATIOI JOIN M37 PASS SOUTHGATE INDUSTRI GE PASS MOSSKOLNIK ON RAMP, TUF GSWAY HOSPITAL) TURN LEFT IN TO (RANK IN ABOURTOWN. FROM ABOUR TO DICKENS ROAD, TURN LEFT INTO M OBS OFF RAMP (DROP ONLY) BACK TO RWICK AVENUE, RIGHT INTO ALICE STI RIGHT INTO RUSSEL STREET, LEFT INT NO: 108 AND RETURN USING THE SAMI	CLINICON N ON THE AL AREA, RN LEFT T DPPENHE TOWN MA 14 FREEW FREEW REET, RIG TO ALEXA	I THE RIGHT, PASS KWASHABALALA LEFT, TURN RIGHT INTO MASON R PROCEED TO CROSS THE FREEW O JOIN KINGSWAY ROAD, (PROCEE IMER ROAD AND PROCEED STRAIG LL TURN LEFT INTO ABOUR ROAD, AYNORTH BOUND, PROCEED AND AY, TURN LEFT INTO MOORE ROAD, GHT INTO GREY STREET, RIGHT INT NDRA STREET, AND PROCEED TO	A ON THE OADTURN AY OVER ED TO SHT INTO TURN TURN LEFT , RIGHT TO SMITH

PROVINSIALE KOERANT, 19 JULIE 2018

		transport Department: Transport Province of KwaZulu-Natal		GAZETTE LGKZNG12-2018-JUL REGION: ALL
12.5	FROM K	WAMAKHUTHA TO ISIPINGO VIA	ARBOURTOWN.	
	ON THE L SOMPUK THE FULL PASSING KYNOCHI INTO OPF AND PRO ROAD TO (GRANTS TO PROS LEFT, TU RANK NO	EFT PASS KWAMAKHUTHA CLIN ANE ROAD, PASS KWAMAKHUTH GOSPEL CHURCH (KWAMAKHUT ZUZUMQHELE HIGH SCHOOL O ROAD, PASS SIYADUMA DEPOT PENHEIMER, PASS EZIMBOKODV CEED TO TAXI RANK IN ARBOUF JOIN OPPENHEIMER ROAD, PAS), ON THE LEFT, CROSS OVER T PECTOON ROAD, PASS DEPT O	IC ON THE RIGHT, PASS KWA A SERVICE STATION ON THE THA CEMETERY ON THE RIG N THE LEFT JOIN M37, TURN I ON THE RIGHT, TURN LEFT IN VENI RAILWAY STATION, TUR & TOWN. FROM ARBOUR TOV SS CHICKEN LICKEN ON THE HE FREEWAY, TURN LEFT IN F HOME AFFAIRS ON THE LEF AD, TURN RIGHT TO PARDY F AME ROUTE. NO PICKING UP	E RIGHT, TURN RIGHT NEXT TO HT), PROCEED STRAIGHT TILL RIGHT INTO PARKS BRIDGE INTO NTO DICKEN ROAD, TURN RIGHT IN RIGHT INTO ARBOUR ROAD, WN TAXI RANK CROSS ARBOUR RIGHT, PASS SHELL GARAGE TO KINGS WAY ROAD, PROCEED FT, PASS TRADE CENTRE ON THE ROAD INTO KWAMAKHUTHA TAXI P OF PASSENGERS BETWEEN
12.6	ARBOUR	TOWN TO KWA MAKHUTHA.		
	PROCEEI RIGHT IN	PPROVED TAXI IN ARBOURTOWI D STRAIGHT, PASS WOODHOUS TO M37 KWAMAKHUTHA, TURN I RECT AND RETURN USING THE S	E USING M37 PROCEED STRA EFT TO MAIN ROAD AND PRO	
12.7	KWAMAK	KHUTHA TO ATHLONE PARK VIA	ARBOURTOWN.	
	PROCEEI RIGHT HA ROAD, PA WARNER TURN LEI TURN RIC KWAMAK	AND SIDE, TURN LEFT TO CROSS ASSKINGSWAY HOSPITAL ON TH ROAD, TO ATHLONE PARK CEN FT INTO LINXOUT ROAD, TURN F GHT INTO ABOUR ROAD AND PR	GARAGE, PASS THE SOUTH OVER THE FREEWAY AND T E LEFT. TURN LEFT INTO KIN TRE IN RANK 66.FROM ATHLC GHT INTO DICKING ROAD, C DCEED TO TAXI RANK IN ARB EAPPROVEDCONDITIONS:THE	GATE INDUSTRIAL AREA ON THE TURN LEFT INTO KINGSWAY IG ROAD TURN LEFT INTO ONE PARK CENTRE RANK 66, ROSS OVER THE FREEWAY, BOUTOWN, TURN TO E APPLICANTS ARE ALLOWED TO

		transport Department: Transport Province of KwaZulu-Natal		GAZETTE LGKZNG12-2018-JUL REGION: ALL	
1)	Application I	Number: APP0098468	2)	Gazette Number: LGKZNG12-2018-JUL	
3)	Applicant: ZI ID NO. 73090 Association:		4)	Applicant Address: 2 FLAMBOYANTAVENUE BALLITO DURBAN KWA-ZULU NATAL 4399	
5)	Existing Lice ID NO. NOT A	ence Holder: NOT APPLICABLE APPLICABLE	6)	Existing Licence Holder Address: NOT APPLICABLE	
7)	Type of appl	ication: NEW OPERATING LICENCE	8)	Operating Licence Number: NOTAVAILABLE	
9)	Vehicle Type	: MINIBUS	10)	1 X 15 (SEATED) + 0 (STANDING)	
11)	Region: GRE	ATER NORTH			
12.1	BHOOLA	S TAXI RANK TO TONGAAT VIA VERULAM.			
	2.1. FROM BHOOLAS TAXI RANK TURN LEFT INTO INDUSTRIAL PARK ROAD, PROCEED ALONG THEN DROP PASSENGERS TURN LEFT INTO PHOENIX HIGHWAY AND DRIVE STRAIGHT ALONG THIS ROAD UNTIL TURNING LEFT INTO NORTHEN DRIVE DROP OF PASSENGERS. OR TURN LEFT INTO FERNHAM DRIVE PICK N' DROP AND LEFT AGAIN INTO LENHAM DRIVE. THEN TURN LEFT INTO NORTHEN DRIVE (PICK & DROP) AND LEFT AGAIN INTO R102 TOWARDS VERULAM DROP OFF ONLY. TURN RIGHT INTO WICK STREET AND LEFT INTO IRELAND STREET AND TURN LEFT INTO VERULAM TAXI RANK. FROM VERULAM (DROP OFF) TURN LEFT INTO IRELAND STREET AND LEFT INTO MOSS STREET. PROCEED RIGHT INTO SHALIMAR ROAD THEN RIGHT INTO VINCENT DICKENS ROAD THEN LEFT INTO R102 TOWARDS TONGAAT BECOMING MAIN ROAD. TURN LEFT INTO MARKET LANE THEN DRIVE STRAIGHT INTO TONGAAT TAXI RANK LOAD AND BACK TO BHOOLAS DOING THE SAME ROUTE.				
	2. ALTERI	NATIVE ROUTE TO TONGAAT VIA VERULAN	И.		
	2.2. FROM BHOOLAS TAXI RANK TURN RIGHT INTO INDUSTRIAL PARK ROAD THEN LEFT TURN INTO AN ON RAMP TO M25.TURN LEFT INTO N2 FREEWAY AND THEN LEFT INTO M41/ R102 TOWARDS VERULAM RIGHT NORTHEN DRIVE DROP OFF ONLY, LEFT OLD MAIN ROAD AND LEFT UMDLOTI LINK/ M27 THEN PROCEED ALONG USING THE FORWARD ROUTE AS STATED ABOVE, OR PROCEED ALONG INDUSTRIAL PARK DRIVE THEN TURN LEFT INTO M25 AND LEFT INTO R102 PASS THROUGH TO WHITEHOUSE IN PHOENIX AND THEN PROCEED ALONG R102 TOWARDS VERULAM TAXI RANK DROP OFF AND PROCEED TO TONGAAT LEFT INTO IRELAND STREET, INTO MOSS STREET. FROM VERULAM (DROP OFF) TURN LEFT INTO IRELAND STREET AND LEFT INTO MOSS STREET. PROCEED RIGHT INTO SHALIMAR ROAD THEN RIGHT INTO VINCENT DICKENS ROAD THEN LEFT INTO R102 TOWARDS TONGAAT BECOMING MAIN ROAD. TURN LEFT INTO MARKET LANE THEN DRIVE STRAIGHT INTO TONGAAT TAXI RANK LOAD AND BACK TO BHOOLAS DOING THE SAME ROUTE.				
		IG R102 THEN DRIVE BACKWARDS USING ⁻ RNATIVE REVERSE ROUTE.	THE S	AME FORWARD ROUTE.	
	FROM TO RIGHT IN FREEWA) N2 F OWAF	RDS KWAMASHU THEN PROCEED ALONG	

		transport Department: Transport Province of KwaZulu-Natal		GAZETTE LGKZNG12-2018-JUL REGION: ALL
12.2		S TAXI RANK TO PHOENIX F	PLAZA. EFT INTO INDUSTRIAL ROAD THEN LEFT	AGAIN INTO PHOENIX
	HIGHWAY STREET F PHOENIX LONGCRO	PROCEED ALONG AND TU PICK AND DROP. TURN RIGI TAXI RANK OR ALTERNATI OFT DRIVE AND LEFT INTO DORA STREET DROP OF P.	RN RIGHT INTO RYDALVALE DRIVE THEN HT INTO PANDORA STREET THEN TURN VELY, PROCEED ALONG RYDAVALE DRIV PHOENIX HIGHWAY, LEFT INTO PARTHE ASSENGERS THEN TURN LEFT INTO THE I BACK TO BHOOLAS TAXI RANK DOING	N LEFT INTO PARTHENON LEFT AND DRIVE INTO VE AND TURN LEFT INTO NON STREET AND LEFT PHOENIX TAXI RANK
	REVERSE	ROUTE.		
	FROM PH	OENIX TAXI RANK DRIVE B	ACKWARDS USING THE SAME FORWARE	O ROUTE.
	DRIVE AL GILHAM WESTHAI	ONG INDUSTRIAL PARK RC AVENUE AND DRIVE ALONG /I DRIVE THEN LEFT INTO L	I'S SUPERMARKET AND OHLANGA CASH AD, TURN LEFT INTO FERNHAM DRIVE A G AS STATED IN ROUTE 3 ABOVE AND DR ENHAM DRIVE AND RIGHT INTO NORTHE RTHERNON STREET THEN LEFT INTO PHO	ND LEFT AGAIN INTO RIVE BACK ALONG EN DRIVE. THEN LEFT INTO
12.3	3. BHOO	AS TAXI RANK TO WHITE H	IOUSE, PHOENIX.	
	ABERDAF	RE DRIVE TURN LEFT ALON	EFT INTO PHOENIX INDUSTRIAL ROAD A NG ABERDARE DRIVE AND FINALLY TURI SE DRIVE AND THEN LEFT INTO R102.	
	ALTERNA	TIVELY,		
	TURN LEI RIGHT IN PROCEEI MONTGO	T INTO R102.TURN LEFT IN TO FIELD ROAD, RIGHT INT O TO JOIN GOLF COURSE D MERY DRIVE THEN TURN L D RIGHT INTO HILLHEAD R	ROM ABERDARE DRIVE AND PROCEED ITO MARSHALL DRIVE, RIGHT INTO BURN O SIPHOSETHU DRIVE AND THEN LEFT II RIVE RIGHT INTO FLANDERS DRIVE, TUF EFT INTO GOLF COURSE DRIVE THEN LE OAD THEN TURN LEFT INTO R102 DRIVE	NSIDE ROAD AND THEN NTO SUGAR MILL WAY. RN AROUND AT EFT INTO CORNUBIA
	ALTERNA	TIVE ROUTE:		
	STRAIGH		IGHT INTO INDUSTRIAL PARK ROAD AND 02 THEN DRIVE ALONG TO WHITEHOUSE	
	FROM WH	IITEHOUSE PROCEED ALOI	NG R102 THEN TURN RIGHT M25 AND DR ME FORWARD ROUTE OR ALTERNATIVE	
	FROM BH ABERDAF HIGHWAY	RE DRIVE TURN LEFT ALON	OUSE, PHOENIX. EFT INTO PHOENIX INDUSTRIAL ROAD AI NG ABERDARE DRIVE AND FINALLY TURI GE DRIVE AND THEN LEFT INTO R102 ANI	N RIGHT INTO PHOENIX
	ALTERNA	TIVE ROUTE:		
	STRAIGH		IGHT INTO INDUSTRIAL PARK ROAD AND 02 THEN DRIVE ALONG TO WHITEHOUSE	
	FROM WH	IITEHOUSE PROCEED ALOI	NG R102 THEN TURN RIGHT M25 AND DR AME FORWARD ROUTE OR ALTERNATIVE BOVE.	



Department: Transport **Province of KwaZulu-Natal** GAZETTE LGKZNG12-2018-JUL REGION: ALL

12.4 4.BHOOLAS STORE TO VERULAM VIA PHOENIX RESIDENTIAL AREA.

FROM BHOOLAS TAXI RANK TURN LEFT INTO INDUSTRIAL PARK ROAD PROCEED ALONG THEN TURN LEFT INTO PHOENIX HIGHWAY AND PROCEED STRAIGHT AND TURN LEFT INTO NORTHEN DRIVE, PROCEED UNTIL R102 AND TURN LEFT INTO IT, TURN RIGHT INTO WICK STREET AND LEFT INTO AND LEFT INTO IRELAND STREET AND LEFT INTO VERULAM TAXI RANK. OR

ALTERNATIVELY FROM BHOOLAS RANK, TURN LEFT INTO INDUSTRIAL PARK ROAD AND LEFT INTO FERNHAM DRIVE AND LEFT AGAIN INTO LEBNHAM DRIVE, THEN TURN LEFT INTO NORTHEN DRIVE AND LEFT AGAIN INTO R102 TOWARDS VERULAM, INTO WICKS STREET AND LEFT INTO IRELAND AND LEFT INTO VERULAM TAXI RANK.

	transport Department: Transport Province of KwaZulu-Na		GAZETTE LGKZNG12-2018-JUL REGION: ALL
1)	Application Number: APP0099366	2)	Gazette Number: LGKZNG12-2018-JUL
3)	Applicant: E NXUMALO ID NO. 4011190163082 Association: ISIPINGO-DURBAN TAXI	4) ASSOCIATION	Applicant Address: 30464 UMVUNZANA RESERVE UMBUMBULU 4105
5)	Existing Licence Holder: MJ NXUMAL ID NO. 3410105528085	O 6)	Existing Licence Holder Address: PO BOX 38 UMBUMBULU 4105
7)	Type of application: DECEASED TRAI	NSFER 8)	Operating Licence Number: LGKZN1103000574
9)	Vehicle Type: MINIBUS	10)	1 X 15 (SEATED) + 0 (STANDING)
11)	Region: NINGIZMU 1		
12.1	FROM ISIPINGO TAXI RANK ON AL LEFT INTO THOMAS LANE. RIGHT PROSPECTION ROAD (R102). LEF SYDNEY ROAD, INTO WARWICK A PROCEED ALONG WEST STREET INTO ALIWAL STREET, LEFT INTO MARKET ROAD ROCEED ON MA PROSPECTON ROAD (R102), LEFT ISIPINGO TAXI RANK 49- OFFLO/ MARKET ROAD PROCEED ON MA PROSPECTON ROAD (R102), LEFT ISIPINGO TAXI RANK 1.2. ALTERNATE: FROM ISIPINGO TAXI TAXI RANK ON PROSPECTON RO LEFT INTO JOYNER ROAD, LEFT I AROUND AT SAPREF REFINERY O AVENUE, RIGHT INTO PROSPECT ROUTE 1 AND RETURN ALONG TH RETURN ROUTE DURBAN TO ISIF	INTO CHURCH LANE, L T INTO N2, LEFT INTO N VENUE, RIGHT WEST S , LEFT INTO FIELD STRE ORDINANCE ROAD, ST AD.1.1. RETURN ROUTE RKET ROAD, PROCEED I INTO OLD MAIN ROAD XI RANK, ALEXANDRA A AD OUTSIDE TOYOTA M NTO THE EAST AVENUE GATES, AND PROCEED ON ROAD, RIGHT INTO HE SAME ROUTE TO ISII	JRN RIGHT INTO ALEXANDER AVENUE TURN LEFT INTO OLD MAIN ROAD, RIGHT INTO M4, LEFT INTO MOORE ROAD, RIGHT INTO STREET TO THEATRE LANE TAXI RANK (Z) OR EET, RIGHT INTO COMMERCIAL ROAD. LEFT TRAIGHT INTO LEOPOLD STREET, PROCEED TO DURBAN TO ISIPINGO FROM RANK 49 ON O TO JOIN M4, LEFT N2, RIGHT INTO O, RIGHT INTO ALEXANDRA AVENUE, LEFT INTO AVENUE PROCEED AS PER ROUTE ONE TO MAIN GATE, PROCEED ON PROSPECTON ROAD, E ROAD. RIGHT INTO REFINERY DRIVE, TURN ON REFINERY DRIVE. RIGHT INTO THE EAST N2- AND PROCEED TO RANK 49 AS PER PINGO TAXI RANK1.3. IK ON THEATRE LANE, LEFT INTO WEST O STREET, LEFT INTO MARKET ROAD, JOIN M4,
12.2	STOP, WHICH SHALL EXCLUDE BI 2.ON THE IN BOUND TRIP TO DUF ENTERING THE N2, UNTIL REACH 3.ON THE RETURN TRIP TO ISIPIN PROSPECTION OR ISIPINGO. 4.ENTRY OR RANKING ON PRIVAT OF THE LANDLORD, A COPY OF V 5.WITHOUT HAVING ENTERED IN ROUTE, AS CONTEMPLATED BY S DOWN OF PASSENGERS ON SUC BE SUPPLIED TO THE BOARD. 6.AT RANKS, WHETHER ON – STF ACCOMODATED IN THE DEMARC, ELSEWHERE AT DESIGNATED HO 7.RANK PERMITS OR LETTERS O MUNICIPAL AREAS, IN PARTICULA 8.THE ALLOCATION OF ANY ROUT HAS BEEN APPROVED AND ALLO SHOULD IT TRANSPIRE THAT THE DUE TO IT HAVING BEEN APPROV THE BOARD OR AS A RESULT OF RETURNED TO THE BOARD FOR O	UP AND/OR SET DOWN US STOPS. BAN, NO PASSENGERS ING RANK 49 AND Z TA IGO, NO PASSENGERS IE PROPERTY IS NOT P WHICH MUST BE SUPPL TO AN AGREEMENT WIT SECTION 88(2)(B) OF AC H ROUTE IS NOT PERM REET OR OFF – STREET ATED AREA MAY OCCU DIDING AREAS. F AUTHORITY MUST BE AR MAJOR TOWNS AND TE OR PORTION OF A R CATED IN GOOD FAITH E ROUTE OR PORTION TO AN ERROR. IN SUCH IN CORRECTION.	MAY BE SET DOWN UNTIL REACING PERMITTED WITHOUT WRITTEN PERMISSION IED TO THE BOARD. TH OTHER OPERATORS ON A COMMON CT 22 OF 2000, THE PICKING UP OR SETTING INTTED. A COPY OF SUCH AGREEMENT MUST T, ONLY THE TAXIS THAT CAN BE IPY THE RANK, EXCESS VEHICLES MUST HOLD E PRODUCED IN RESPECT OF ALL RANKS IN

			transport Department: Transport Province of KwaZulu-Natal		GAZETTE LGKZNG12-2018-JUL REGION: ALL
1)	Api	olication N	lumber: APP0099390	2)	Gazette Number: LGKZNG12-2018-JUL
3)	Apj ID I	olicant: So NO. 70020) MHLONGO	4)	Applicant Address: 6 SITHOLE RD NAZERETH, PINETOWN KWAZULU-NATAL KWA-ZULU NATAL 3610
5)	Exi ID I	sting Lice NO. NOT A	nce Holder: NOT APPLICABLE PPLICABLE	6)	Existing Licence Holder Address: NOT APPLICABLE
7)	Тур	e of appli	cation: NEW OPERATING LICENCE	8)	Operating Licence Number: LKNKZN0115206
9)	Veł	nicle Type	: MINIBUS TAXI	10)	1 X 9-16 (SEATED) + 0 (STANDING)
11)	Reg	gion: DUR	BAN WEST		
12.1		DRIVE, RI OFF-RAM STREET, A RETURN I FROM AN INTO UNE	GHT INTO CAVERSHAM, RIGHT INTO THE I P TO BEREA ROAD NORTH, ALONG SOLDII AND PROCEED TO THE TAXI RANK ALLOC/ ROUTE: APPROVED TAXI RANK, ALONG THE N3, IN	M13, II ER'S V ATED NTO TI LEFT	HE M13, LEFT INTO AN OFF-RAMP TO M7, LEFT INTO WINSTON CHURCHILL DRIVE, RIGHT
12.2		FROM NA INTO CAV ROAD, RI INTO PINE 2.1 PINET RETURN I FROM PIN FORREST SCHOOL RICHMON RIDGE DF RETURN I FROM PIN CAVERSH HERBERT ROAD, LE INTO JAM NAZARET FROM PIN CAVERSH JELICO S PARK, BA MERRIFIE	ERSHAM, LEFT INTO CREAK STREET, INTO GHT INTO FORRESTER ROAD, LEFT INTO (ETOWN RANK IN THE VICINITY OF MOODIE OWN TO NAZARETH AND ISLAND VIA ASHI ROUTE 1 IETOWN TAXI RANK, INTO DALES AVENUE ROAD, LEFT INTO MARIANHILL ROAD, LEF AND RETURN ALONG VOORTREKKER STR D ROAD (M1), LEFT INTO SEVENTH AVENU RIVE, LEFT INTO HOLZNER ROAD, RIGHT IN ROUTE 2 IETOWN TAXI RANK, INTO DALES AVENUE IAM, RIGHT INTO MARIAN RIDGE DRIVE, LE ROAD, LEFT INTO STREICHER PLACE, LEFT INTO ACACIAN H.	D VOC CROM , HILL EY , RIGH T INT JE, RIGH ITO RI , RIGH ROAD , RIGH VE, RI D BRE ROAD FT INT	AT INTO CROMPTON STREET, RIGHT INTO O VOORTREKKER STREET, INTO PROMET LEFT INTO MARIANHILL ROAD, LEFT INTO GHT INTO ADAMS ROAD, RIGHT INTO MARIAN UDLOFF ROAD, AND PROCEED TO ISLAND. AT INTO CROMPTON STREET, INTO TO AZALEA ROAD, RIGHT INTO JAMES INTO HOLZNER ROAD, RIGHT INTO JAMES INTO HOLZNER ROAD, RIGHT INTO RUDLOFF ER ROAD, RIGHT INTO SAUTER DRIVE, RIGHT , INTO WILSON ROAD AND PROCEED TO AT INTO CROMPTON STREET, INTO GHT INTO MERRIFIELD ROAD, LEFT INTO NT ROAD, VIA TRAFALGAR CIRCLE, MOSLEY D, LEFT INTO JELICO STREET, LEFT INTO FO LESTER ROAD, LEFT INTO FRARA DRIVE,
12.3	,	FROM NA INTO ADA WESTME, ROAD, LE INTO MON HILLCLIM LEFT INT(MS ROAD, LEFT INTO SEVENTH AVENUE, AD ROAD, RIGHT INTO CIRCUIT ROAD, RIG FT INTO TAFFORD ROAD, LEFT INTO HILLO ITE CARLO ROAD, RIGHT INTO LEEUKOP F	RIGHT HT IN CLIMB ROAD, O GILI ROAD	TO LARK ROAD, LEFT INTÒ ALEXANDER ROAD, RIGHT INTO MONZA ROAD, RIGHT , RIGHT INTO GOODWOOD ROAD, INTO LITS ROAD, RIGHT INTO RICHMOND ROAD, , LEFT INTO MARIAN RIDGE DRIVE, INTO

		transport Department: Transport Province of KwaZulu-Nata	1	GAZETTE LGKZNG12-2018-JUL REGION: ALL
12.4	FROM NA INTO MAF ROAD, LE INTO SHE -OR- {LEFT INT INTO ESC CAVERSF	ZARETH INTO WILSON DR RITZ ROAD, RIGHT INTO CA FT INTO ESCOM ROAD, RI EPSTONE ROAD, RIGHT INT O SHEPSTONE ROAD, RIG COM ROAD, RIGHT INTO OL	HT INTO REGENT STREET, RIGHT IN D MAIN ROAD, LEFT INTO CROMPTC DAD, LEFT INTO LESTER ROAD, RIGH	INTO LESTER ROAD, RIGHT ET - {RIGHT INTO OLD MAIN NTO REGENT STREET, LEFT ITO CHALSEA AVENUE, LEFT ON STREET} - INTO
12.5	FORWAR FROM NA JAMES HI ROAD, IN HOSPITA RETURN FROM ST ROAD, RI	D ROUTE: ZARETH ALONG MKHIZE R ERBERT ROAD, LEFT TO S, TO MARIANHILL ROAD, INT L. ROUTE: ' MARY'S HOSPITAL, ALON GHT INTO RUDLOFF ROAD TO ACACIA ROAD, RIGHT II	ARY'S HOSPITAL): (AMENDMENTS) OAD, INTO WILSON DRIVE, LEFT INT AUTER DRIVE, RIGHT INTO RUDLOFF O ABBOT FRANCIS ROAD, AND PRO G ABBOT ROAD, INTO MARIANHILL R , LEFT INTO SAUTER DRIVE, RIGHT I NTO WILSON DRIVE, INTO MKHIZE R	ROAD, LEFT INTO HOLZNER CEED TO ST. MARY'S COAD, RIGHT INTO HOLZNER NTO JAMES HERBERT ROAD,

		transport Department: Transport Province of KwaZulu-Natal		GAZETTE LGKZNG12-2018-JUL REGION: ALL
1)	Application I	Number: APP0099755	2)	Gazette Number: LGKZNG12-2018-JUL
3)	ID NO. 2017/	OZULU ENTERPRISE AND EVENTS 134193/07 NOT AVAILABLE	4)	Applicant Address: 103 STALWART SIMELANE STREET DURBAN 4001
5)	Existing Lice ID NO. NOT /	ence Holder: NOT APPLICABLE APPLICABLE	6)	Existing Licence Holder Address: NOT APPLICABLE
7)	Type of appl	ication: NEW OPERATING LICENCE	8)	Operating Licence Number: NOTAVAILABLE
9)		: NOT AVAILABLE	10)	4 x 36+ (SEATED) + 0 (STANDING)
11)	Region: DUF	RBAN CENTRAL		
12.1	LUGGAGI MASABAL PIETERM CITY, BAG ONTO N1 LEFT INT CENTRE) COLESBL TOUWSR STREET I SAME RC ROUTE 2 VIA UMTA FROM I YENGWA STREET, (PORTSH HIBBERD PICK UP I PASS UV STOP OP EDWARD PASS LIB BACK UP J ROAD EN PASS CR SHELL GJ PASS WC CAPE TO VIA THE 3 LONDON, PERSON/ EVENTS 0 STREET, DADOO S TOWARD	ÁLA YENGWA STREET, TURN RIGHT INTO ARITZBURG AND ESCORT, PASS LADYSMI CK ONTO N3 PROCEED ONTO N5 VIA BETH TOWARDS BLOEMFONTEIN, NELSON MAN O ATT HORAK STREET AND TURN RIGHT II PROCEED TO BLOEMFONTEIN RAILWAY S JRG, HANOVER, RICHMOND, THREE SISTE IVER, WORCESTER, PAARL, BELLVILLE TC NTO ADDERLEY STREET PROCEED TO CA UTE IN REVERSE. ALTERNATIVE ROUTE FROM DURBAN STA ATA AND BEAUFORT WEST PASSENGERS N DURBAN STATION TURN LEFT INTO JELF T STREET TURN RIGHT INTO BRAM FISCHE TURN RIGHT INTO MAGARET MCADI AVEN EPSTONE), PASS MANZIMTOTI, UMGABAB EN, MELVILLE, UMTETWENI AND TURN LEI PASSENGERS AT ENGEN GARAGE, PROCE ONGO , TURN RIGHT INTO MARINE DRIVE POSITE CONSTATIA HOLIDAY FLATS TO PA INTO R61 VIA MBIZANA, PASS MAGUSHEN ODE PROCEED TO NGCOBO, COFIMVAB AND DROP OFF PASSENGERS, PROCEED ITER QUEENSTOWN RAILWAY STATION TO ADOCK GRAAFF REINET ONTO N9 PROCEI ARAGE DROP OFF AND PICK UP PASSENG AND BROUTE ROUTE. ALTERNATIVE ROUTE FROM DURBAN STA KING WILLIAMS TOWN, GRAHAMSTOWN A AL EFFECTS INCLUDING LUGGAGE, FROM	TION ATION ATION ATION ATION ATION ATION ATION ATION ATION ATION ATION ATION A, PRI ATION A, PRI A, PR	LF TAYLOR CRESCENT, TURN RIGHT INTO A FISCHER ROAD PROCEED ONTO N3, VIA ID PROCEED TO HARRISMITH SHELL ULTRA M TO SENEKAL, PROCEED AND JOIN R30 A DRIVE, TURN RIGHT INTO PARFITT AVENUE, ETOGER STREET (OPPOSITE TOURISM DN, PROCEED INRO R706 ONTO N1 S PASS BEAUFORT WEST, LAINGSBURG, DS CAPE TOWN, JOIN HEERENGRACHT DWN RAILWAY STATION RETURN ON THE TO CAPE TOWN 1 DURBAN TO CAPE TOWN THEIR PERSONAL EFFECTS AND LUGGAGE R CRESCENT TURN RIGHT INTO MASABALALA AD, TURN LEFT INTO DR YUSUF DADOO ROCEED TO M4 (SOUTH COAST) JOIN N2 DCCED AND TURN LEFT INTO R620, PASS TO ALLEN STREET (ORIBI PLAZA) DROP AND ACK INTO R620 TOWARDS SHELLY BEACH OFF AND PICK UP PASSENGERS AT A BUS HEPSTONE, RETURN INTO R620 TO PORT GSTAFF, LUSIKISIKI, PASS PORT ST JOHNS, TO DROP OFF AND PICK UP PASSENGERS. MATA AND PROCEED TO ST MARKS STOP TO N6 TOWARDS QUEENSTOWN ,INTO QUEENS UP AND DROP OFF PASSENGERS, PROCEED ID JOIN R61 TOWARDS BEAUFORT WEST PROCEED ONTO N1 TOWARDS LAINSBURG, IRISTIAAN BARNARD STREET PROCEED INTO UP PASSENGERS AND RETURN TO DURBAN TO CAPE TOWN 2 (VIA BUTTERWORT, EAST ORT ELIZABETH) PASSENGERS AND THEIR BAN STATION (NOZULU ENTERPRISE AND ENT, TURN RIGHT INTO MASABALALA YENGWA DCEED AND TURN LEFT INTO DR YUSUF ENUE PROCEED INTO M4 S ONTO N2 ABABA, HIBBERDENE, PORTSHEPSTONE,
	N2 INTO E BATHHUF LEFT INT	KING WILIAMS TOWN RAILWAY STATION, F RST ROAD, PROCEED TOWARDS PORT ELI O NORVIC STREET AND TURN RIGHT INTO	PROCE	



Department: Transport **Province of KwaZulu-Natal** GAZETTE LGKZNG12-2018-JUL

REGION: ALL

VIA GREYVILLE ROAD, JOIN R102 ONTO N2 PROCEED TOWARDS PLETTERNBERG BAY VIA HUMANSDORP AND STORMS RIVER, KNYSNA, GEORGE TOWARDS RIVERSIDE, HEIDELBURG, SWELLENDAM, REVIERSONDEREND TOWARDS SOMERSET WEST PROCEED AND JOIN R44 INTO N1 PASS BELLVILLE INTO HEERENGRACHT STREET AND ADDERLY STREET AND SET DOWN AT CAPE TOWN STATION. RETURN VIA THE SAME ROUTE BACK TO DURBAN.

ROUTE 4 DURBAN STATION TO PRETORIA VIA JOHANNESBURG PASSENGERS WITH THEIR PERSONAL EFFECTS AND LUGGAGE, FROM DURBAN STATION TURN LEFT INTO JELF TAYLOR CRESCENT TURN RIGHT INTO MASABALALA YENGWA STREET, TURN RIGHT INTO BRAM FISCHER ROAD PROCEED ONTO N3, PASS PIETERMARITZBURG, ESCORT, LADYSMITH PROCEED TO HARRISMITH TURN INTO HARRISMITH SHELL ULTRA CITY, BACK INTO N3 TURN LEFT TOWARDS WARDEN PROCEED ON N3 PASS HEIDELBURG, VOSLOORUS, PROCEED INTO M1 TOWARDS JOHANNESBURG TURN LEFT INTO SMITH STREET AND PROCEED TO JOHANNESBURG PARK STATION DROP OFF AND PICK UP PASSENGERS, TURN RIGHT INTO RISSIK STREET, TURN LEFT INTO WOLMARANS STREET INTO SMITH STREET TURN INTO M1 AND PROCEED PASS MIDRAND, CENTURION TOWARDS PRETORIA BOSMAN STREET AND SET DOWN AT BOSMAN STATION TO DROP AND LOAD PASSENGERS AND THEIR EFFECTS. RETURN THE SAME ROUTE BACK TO DURBAN.

ROUTE 5 DURBAN TO EAST LONDON VIA IDUTYWA AND BUTTERWORTH PASSENGERS WITH THEIR PERSONAL EFFECTS AND LUGGAGE, FROM DURBAN STATION TURN LEFT INTO JELF TAYLOR CRESCENT TURN RIGHT INTO MASABALALA YENGWA STREET, TURN RIGHT INTO BRAM FISCHER ROAD, TURN LEFT INTO DR YUSUF DADOO STREET ,LEFT INTO MAGARETE MCADI AVENUE PROCEED INTO M4 (SOUTH COAST),PROCEED ONTO N2 TOWARDS PORT SHEPSTONE PASS AMANZIMTOTI, UMGABABA, HIBBERDENE, PORT SHEPSTONE, MARBURG, IZINGQOLENI, HARDING, KOKSTAD, MOUNT AYLIFF DROP AND LOAD PASSENGERS, RODE, MOUNT FRERE DROP AND LOAD PASSENGERS, QUMBU DROP AND LOAD PASSENGERS, TSOLO DROP AND LOAD PASSENGERS PROCEED ON N2 TOWARDS EAST LONDON INTO CAMBRIDGE ROAD AND SET DOWN AT EAST LONDON RAILWAY STATION RETURN ON THE SAME ROUTE.

ROUTE 6 DURBAN TO PORT ELIZABETH VIA BLOEMFONTEIN AND EAST LONDON PASSENGERS AND THEIR PERSONAL EFFECTS AND LUGGAGE FROM DURBAN STATION TURN LEFT INTO JELF TAYLOR CRESCENT TURN RIGHT INTO MASABALALA YENGWA STREET, TURN RIGHT INTO BRAM FISCHER ROAD, PROCEED TO N3, PASS PIETERMARITZBURG, ESCOURT, LADYSMITH, TOWARDS HARRISMITH TURN LEFT INTO HARRISMITH SHELL ULTRA CITY, BACK ONTO N3 TURN LEFT TOWARDS WARDEN PROCEED ANT TURN LEFT ONTO N5 TOWARDS BETHLEHEM, PROCEED PASS SENEKAL, WINBERG, PROCEED ONTO N1 TOWARDS BLOEMFONTEIN DROP OFF AND PICK UP PASSENGERS AND BLOEMFONTEIN STATION, PROCEED ONTO N6, PASS RENDERSBURG, SMITHFIELD, ALIWAL NORTH, PASS JAMES TOWN, STERKSTROOM, PROCEED TO QUEENSTOWN RAILWAY STATION DROP OFF AND PICK UP PASSENGERS, PROCEED AND JOIN R67 TOWARDS GRAHAMSTOWN, ONTO N2 PASS COLCHESTER, SWARTKOPS TOWARDS PORT ELIZABETH AND SET DOWN AT PORT ELIZABETH RAILWAY STATION RETURN ON THE SAME ROUTE.

ROUTE 7 PASSENGERS AND THEIR PERSONAL EFFECTS AND LUGGAGE FROM DURBAN STATION TURN LEFT INTO JELF TAYLOR CRESCENT TURN RIGHT INTO MASABALALA YENGWA STREET, TURN RIGHT INTO BRAM FISCHER ROAD, PROCEED TO N3, TURN LEFT ONTO N2 STANGER, PROCEED STRAIGHT ON N2 AND TURN LEFT INTO 304 PROCEED AND TURN RIGHT INTOAND LEFT INTO BULLION BLVD PROCEED AND STOP AT RETURN ON THE SAME ROUTE TIME TABLE 1. DURBAN STATION TO PRETORIA VIA JOHANNESBURG PARK STATION FORWARD JOURNEY DEPART: TIME ARRIVAL TIME DURBAN STATION 11:30AM PIETERMARITZBURG 12:30PM PIETERMARITZBURG 12:45 HARRISMITH SHELL 15:30PM HARRISMITH 15:45 JOHANNESBURG PARK S 18:00PM JOHANNESBURG PARK S 18:15 BOSMAN STATION 19:40PM RETURN JOURNEY DEPART: TIME ARRIVAL TIME BOSMAN STATION 10:15AM JOHANNESBURG PARK S 11:10AM JOHANNESBURG PARK S 11:30PM HARRISMITH SHELL 15:30PM HARRISMITH SHELL 16:00PM PIETERMARITZBURG 18:35PM PIETERMARITZBURG 18:45PM DURBAN STATION 19:40PM TIME TABLE 2. DURBAN STATION TO PRETORIA VIA JOHANNESBURG PARK STATION FORWARD JOURNEY DEPART: TIME ARRIVAL TIME DURBAN STATION 22:00PM PIETERMARITZBURG 23:10PM PIETERMARITZBURG 23:30PM HARRISMITH SHELL 01:30AM HARRISMITH 02:00AM JOHANNESBURG PARK S 05:30AM JOHANNESBURG PARK S 05:45AM BOSMAN STATION 06:30AM RETURN JOURNEY DEPART: TIME ARRIVAL TIME BOSMAN STATION 20:45PM JOHANNESBURG PARK S 21:35PM JOHANNESBURG PARK S 22:00PM HARRISMITH SHELL 01:30AM HARRISMITH SHELL 02:00AM PIETERMARITZBURG 05:20AM PIETERMARITZBURG 05:30AM DURBAN STATION 06:30AM TIME TABLE 3. DURBAN STATION TO CAPE TOWN VIA BLOEMFONTEIN FORWARD JOURNEY DEPART: TIME ARRIVAL TIME DURBAN STATION 12:00PM PIETERMARITZBURG 13:00PM PIETERMARITZBURG 13:20PM HARRISMITH SHELL 16:30PM HARRISMITH 17:00PM BETLEHEM 18:40PM



Department: Transport **Province of KwaZulu-Natal** GAZETTE LGKZNG12-2018-JUL REGION: ALL

BETLEHEM 19:00PM WELKOM 21:35PM WELKOM 21:50PM BLOEMFONTEIN 23:00PM BLOEMFONTEIN 23:15PM COLESBURG SHELL ULTRA 01:30AM COLESBURG 01: 45AM BEAUFORT WEST 03:50AM BEAUFORT WEST 03:00AM TOUWSRIVER 06:30AM TOUWSRIVER 06:45AM CAPE TOWN STATION 09:15AM RETURN JOURNEY FROM CAPE TOWN TO DURBAN VIA BLOEMFONTEIN DEPART: TIME ARRIVAL TIME CAPE TOWN 12:00PM TOUWSRIVER 13:00PM TOUWSRIVER 13:20PM BEAUFORT WEST 16:30PM BEAUFORT WEST 17:00PM COLESBURG 18:40PM COLESBURG 19:00PM BLOEMFONTEIN 21:35PM BLOEMFONTEIN 21:50PM WELKOM 23:00PM WELKOM 23:15PM BETLEHEM 01:30AM BLETLEHEM 01: 45AM HARRISMITH 03:50AM HARRISMITH 03:00AM PIETERMARITZBURG 06:30AM PIETERMARITZBURG 06:45AM DURBAN 09:15AM 4. DURBAN STATION TO UMTATA VIA MOUNT FRERE AND QUMBU FORWARD JOURNEY DEPART TIME ARRIVAL TIME DURBAN STATION 07:30AM PORTSHEPSTONE 09:30AM PORTSHEPSTONE 09:45AM HARDING 10:35AM HARDING 10:55AM KOKSTAD 11:00AM KOKSTAD 11:15AM MOUNT FRERE 12:20PM MOUNT FRERE 13:50PM QUMBU 14:25PM QUMBU 14:45PM UMTATA 15:50PM RETURN JOURNEY DEPART TIME ARRIVAL TIME UMTATA 07:30AM QUMBU 08:25AM QUMBU 08:35AM MOUNT FRERE 09:40AM MOUNT FRERE 09:50AM KOKSTAD 10:30AM KOKSTAD 10:40AM HARDING 11:45AM HARDING 12:50PM PORTSHEPSTONE 13:50PM PORTSHEPSTONE 14:00PM DURBAN STATION 15:55PM 5. DURBAN STATION TO RICHARDS BAY (1) FORWARD JOURNEY DEPART TIME ARRIVAL TIME DURBAN STATION 16:03PM RICHARDS BAY 18:30PM RETURN JOURNEY DEPART TIME ARRIVAL TIME RICHARDS BAY BUS TERMI 19:00PM DURBAN STATION 21:30PM DURBAN STATION TO RICHARDS BAY (2) DEPART TIME ARRIVAL TIME DURBAN STATION 07:00AM RICHARDS BAY 09:30AM DURBAN STATION 10:00AM RICHARDS BAY 12:30PM 6. DURBAN STATION TO EAST LONDON VIA IDUTYWA AND BUTTERWORTH FORWARD JOURNEY DEPART TIME ARRIVAL TIME DURBAN STATION 07:30AM PORTSHEPSTONE 09:30AM PORTSHEPSTONE 09:40AM HARDING 10:35AM HARDING 10:45AM KOKSTAD 11:45AM KOKSTAD 11:50AM MOUNT FRERE 12:50PM MOUNT FRERE 13:00PM QUMBU 14:00PM QUMBU 14:10PM UMTATA 15:15PM UMTATA 15:25PM IDUTYWA 16:30PM IDUTYWA 17:40PM BUTTERWORTH 17:45PM BUTTERWORTH 18:50PM EAST LONDON 20:30PM RETURN JOURNEY DEPART TIME ARRIVAL TIME EAST LONDON 07:30AM BUTTERWORTH 08:25AM BUTTERWORTH 08:35AM IDUTWYA 09:35AM IDUTYWA 09:45AM UMTATA 10:45AM UMTATA 10:50AM QUMBU 11:50AM QUMBU 12:00PM MOUNT FRERE 13:00PM MOUNT FRERE 14:10PM KOKSTAD 15:00PM KOKSTAD 15:10PM HARDING 16:05PM HARDING 16:015PM PORTSHEPSTONE 17:20PM PORTSHEPSTONE 18:30PM DURBAN STATION 20:30PM 7. DURBAN STATION TO KING WILLIAMS TOWN VIA EAST LONDON FORWARD JOURNEY DEPART TIME ARRIVAL TIME DURBAN STATION 07:30AM PORTSHEPSTONE 09:30AM PORTSHEPSTONE 09:45AM HARDING 10:35AM HARDING 10:55AM KOKSTAD 11:00AM KOKSTAD 11:15AM MOUNT FRERE 12:20PM MOUNT FRERE 13:50PM QUMBU 14:25PM QUMBU 14:45PM UMTATA 15:50PM DURBAN STATION 07:30AM PORTSHEPSTONE 09:30AM PORTSHEPSTONE 09:45AM HARDING 10:35AM HARDING 10:55AM KOKSTAD 11:00AM KOKSTAD 11:15AM MOUNT FRERE 12:20PM MOUNT FRERE 13:50PM QUMBU 14:25PM QUMBU 14:45PM UMTATA 15:50PM UMTATA 16:15PM IDUTYWA 17:10PM IDUTYWA 17:20PM BUTTERWORTH 18:20PM BUTTERWORTH 18:30PM EAST LONDON 21:25PM RETURN JOURNEY DEPART TIME ARRIVAL TIME EAST LONDON 07:30AM BUTTERWORTH 10:30AM BUTTERWORTH 10:40AM IDUTYWA 11:40AM IDUTYWA 11:50AM UMTATA 12:50PM UMTATA 13:00PM QUMBU 13:30PM QUMBU 13:40PM MOUNT FRERE 14:15PM MOUNT FRERE 14:25PM KOKSTAD 15:30PM KOKSTAD 15:40PM HARDING 16:40PM HARDING 16:50PM PORTSHEPSTONE 17:50PM PORTSHEPSTONE 18:00PM DURBAN STATION 20:00PM 8. DURBAN STATION TO PORT ELIZABETH VIA GRAHAMS TOWN FORWARD JOURNEY DEPART TIME ARRIVAL TIME DURBAN STATION 07:30AM PORTSHEPSTONE 09:00AM PORTSHEPSTONE 09:15AM HARDING 10:20AM HARDING 10:30AM KOKSTAD 11:30AM KOKSTAD 11:40AM MOUNT FRERE 12:35PM MOUNT FRERE 12:50PM QUMBU 13:45PM QUMBU 13:50PM UMTATA 14:50PM UMTATA 15:00PM IDUTYWA 15:50PM IDUTYWA 16:00PM BUTTERWORTH 16:50PM BUTTERWORTH 17:00PM EAST LONDON 17:50PM EAST LONDON 18:00PM KING WILLIAMS TOWN 19:00PM KING WILLIAMS TOWN 19:10PM GRAHAMS TOWN 18:20PM GRAHAMS TOWN 18:30PM PORT ELIZABETH 19:25PM RETURN JOURNEY DEPART TIME ARRIVAL TIME PORT ELIZABETH 07:30AM GRAHAMS TOWN 08:45AM GRAHAMS TOWN 08:50AM KING WILLIAMS TOWN 09:35AM KING WILLIAMS TOWN 09:45AM EAST LONDON 10:45AM EAST LONDON 10:50AM BUTTERWORTH 13:10PM BUTTERWORTH 13:20PM IDUTYWA 14:10PM IDUTYWA 14:20PM UMTATA 16:30PM UMTATA 16:40PM QUMBU 17:35PM QUMBU 17:40PM MOUNT FRERE 18:40PM MOUNT FRERE 18:50PM KOKSTAD 19:45PM KOKSTAD 19:50PM HARDING 18:50PM HARDING 19:00PM PORTSHEPSTONE 20:00PM PORT SHEPSTONE 20:10PM DURBAN STATION 21:40PM

		transport Department: Transport Province of KwaZulu-Natal			GAZETTE LGKZNG12-2018-JUL REGION: ALL
1)	Application	Number: APP0099932	2)	Gazette Number: LG	KZNG12-2018-JUL
3)	Applicant: D ID NO. 57122 Association:		4)	Applicant Address: 21 DURHAM ROAD WENTWORTH 4052	
5)		ence Holder: NOT APPLICABLE APPLICABLE	6)	Existing Licence Hol NOT APPLICABLE	lder Address:
7)	Type of appl	ication: NEW OPERATING LICENCE	8)	Operating Licence N	umber: NOTAVAILABLE
9)	Vehicle Type	e: MINIBUS	10)	1 X 13 (SEATED) + 0	(STANDING)
		RBAN CENTRAL	•	- · ·	·
12.1	FROM WI TREASUF TREASUF HIGHBUF LEFT INT ROAD, RI INTO VIC BLUFF RC JACOBS ALONG T ROAD, RI STREET, INTO PRI SOLDIER		NUE, VE, LE O OG D, RIC WIEST NTO IX LLE D ILNEF HE ON OFF-I (53B I MMEF ERS V	LEFT INTO OCEANDA EFT INTO NERISSA RO LE ROAD, RIGHT INTO AMOORA RI ROAD, LEFT INTO CF (ORA ROAD, RIGHT IN RIVE, INTO CHAMBER & STREET, LEFT INTO ARAMP TO THE SOUT RAMP TO MOORE RO IN WARWICK AVENUE RCIAL ROAD, LEFT IN WAY AND PROCEED T	LE ROAD, RIGHT INTO DAD, LEFT INTO D RETREAT STREET, OAD, RIGHT INTO CYCAS ROTON ROAD, RIGHT ITO ARALIA CRESCENT, RLAIN ROAD, LEFT INTO BALFOUR ROAD, INTO FHERN FREEWAY (M4), AD, ALONG MOORE 1.1. RIGHT INTO ALICE TO FIELD STREET, RIGHT
12.2		JOURNEY FROM EACH RANK - CITY TO WE ROUTE NO.1.	=N I VV	ORTH 2.1	
	STREET, ALONG T RIGHT IN INTO IXO INTO WIE ROAD, LE OGLE RC RIGHT IN RIGHT IN	ANK NO.53B IN SOLDIERS WAY TO WENTW RIGHT INTO VICTORIA EMBANKMENT, INTO 'HE SOUTHERN FREEWAY, LEFT INTO JACO TO AUSTERVILLE DRIVE, LEFT INTO VICTO RA ROAD, LEFT INTO OLIVE GROVE, INTO EST ROAD, RIGHT INTO WHITEHEAD ROAD, EFT INTO TARA ROAD, LEFT INTO ALABAM/ DAD, RIGHT INTO QUALITY STREET, INTO H TO MARINE DRIVE, LEFT INTO TREASURE TO IPANEMA AVENUE, RIGHT INTO TREAS END POINT AT HAWAII PLACE.	O THE OBS C OR LA\ AMOC , LEFT A ROA IGHBI BEAC	E ON-RAMP TO THE SO OFF-RAMP, LEFT INTO WLER ROAD, INTO AR ORA ROAD, LEFT INTO TINTO CYCAS ROAD, D, RIGHT INTO RETR JRY ROAD, RIGHT INTO H ROAD, LEFT INTO C	OUTHERN FREEWAY (M4), QUALITY STREET, ALIA CRESCENT, LEFT CROTON ROAD, RIGHT LEFT INTO AMOORA EAT STREET, LEFT INTO TO NERRISA ROAD, DCEANDALE ROAD,
	RETURN	ROUTE NO.2.			
	MARKET SOUTHEI RAMP, AI STREET, LEFT INT GROVE, I WHITEHE INTO ALA STREET, TREASUE	ANK NO.53B IN WARWICK AVENUE TO WEN ROAD, INTO WILLIAMS ROAD, LEFT INTO M RN FREEWAY (M4), ALONG THE SOUTHERI LONG JACOBS ROAD, INTO BALFOUR ROAD LEFT INTO LAWLEY STREET, RIGHT INTO O O VICTOR LAWLER ROAD, INTO ARALIA CF INTO AMOORA ROAD, LEFT INTO CROTON EAD ROAD, LEFT INTO CYCAS ROAD, LEFT ABAMA ROAD, RIGHT INTO RETREAT STREE INTO HIGHBURY ROAD, RIGHT INTO NERR RE BEACH ROAD, LEFT INTO OCEANDALE I RE BEACH ROAD, LEFT INTO ST. GERAN GI	IOOR D, LEF QUAL RESCE ROAE INTO ET, LE ISA R ROAD	E ROAD, INTO THE OI EWAY, LEFT INTO CL. TINTO PHILLIP FRAM TY STREET, RIGHT IN ENT, LEFT INTO IXOR/ D, RIGHT INTO WIEST AMOORA ROAD, LEF EFT INTO OGLE ROAD OAD, RIGHT INTO MANEW	N-RAMP TO THE AIRWOOD/JACOBS OFF- ME STREET, INTO HIME NTO AUSTERVILLE DRIVE, A ROAD, LEFT INTO OLIVE ROAD, RIGHT INTO INTO TARA ROAD, LEFT , RIGHT INTO QUALITY RINE DRIVE, LEFT INTO IA AVENUE, RIGHT INTO





REGION: ALL

12.3	FROM RANK NO.53B IN WARWICK AVENUE TO ADDINGTON HOSPITAL AND RETURN INTO MARKET LINK ROAD, RIGHT INTO MARKET ROAD, LEFT INTO WEST STREET, RIGHT INTO POINT ROAD, LEFT INTO SOUTH BEACH AVENUE/BELL STREET - LEFT INTO PRINCE STREET, INTO GILLESPIE STREET LEFT INTO ERSKINE TERRACE, ALONG ERSKINE TERRACE, LEFT INTO RUTHERFORD STREET, RIGHT INTO GILLESPIE STREET - LEFT INTO WEST STREET, LEFT INTO FAREWELL STREET, RIGHT INTO SMITH STREET, RIGHT INTO WARWICK AVENUE, INTO RANK 53B IN WARWICK AVENUE.
12.4	FROM WENTWORTH STARTING POINT TO BLUFF PICK 'N PAY, BLUFF SANLAM CENTRE AND BLUFF MEAT SUPPLY INTO ST. GERAN GROVE, RIGHT INTO TREASURE BEACH ROAD, LEFT INTO IPANEMA AVENUE, LEFT INTO OCEANDALE ROAD, RIGHT INTO TREASURE BEACH ROAD RIGHT INTO MARINE DRIVE, LEFT INTO NERISSA ROAD, LEFT INTO HIGHBURY ROAD, INTO QUALITY STREET, LEFT INTO OGLE ROAD, RIGHT INTO RETREAT STREET, LEFT INTO ALABAMA ROAD, RIGHT INTO TARA ROAD, RIGHT INTO AMOORA ROAD, RIGHT INTO CYCAS ROAD, RIGHT INTO WHITEHEAD ROAD, LEFT INTO WEIST ROAD, LEFT INTO CROTON ROAD, RIGHT INTO AMOORA ROAD, INTO OLIVE GROVE, RIGHT INTO IXORA ROAD, RIGHT INTO ARALIA CRESCENT INTO VICTOR LAWLER ROAD, RIGHT INTO AUSTERVILLE, RIGHT INTO QUALITY STREET, LEFT INTO TARA ROAD, DROP OFF AND PICK UP AT PICK 'N PAY CENTRE, ACROSS GREY'S INN ROAD, RIGHT INTO TARA ROAD, AT THE CORNER OF TARA ROAD AND GREYS INN ROAD DROP OFF AND PICK UP PASSENGERS, CONTINUE ON TARA ROAD TURN RIGHT INTO DE JAGER ROAD INTO BEACH ROAD AND DROP OFF AND PICK UP PASSENGERS AT BLUFF MEAT SUPPLY DIRECT AND RETURN.
12.5	FROM WENTWORTH HOSPITAL IN BOSTON ROAD, TURN RIGHT INTO QUALITY STREET AND PROCEED STRAIGHT, TURN RIGHT INTO RICHARD CARTE ROAD, DROP OFF AND PICK UP PASSENGERS, TURN BACK INTO RICHARD CARTE ROAD, THEN TURN LEFT INTO QUALITY STREET AND PROCEED STRAIGHT AND TURN LEFT INTO BEACON STREET TO WENTWORTH HOSPITAL.
12.6	INTO ST. GERAN GROVE, RIGHT INTO TREASURE BEACH ROAD, LEFT INTO IPANEMA AVENUE, LEFT INTO OCEANDALE ROAD, RIGHT INTO TREASURE BEACH ROAD RIGHT INTO MARINE DRIVE, LEFT INTO NERISSA ROAD, LEFT INTO HIGHBURY ROAD, INTO QUALITY STREET RIGHT INTO BOSTON ROAD INTO WENTWORTH HOSPITAL, RIGHT INTO QUALITY STREET AND PROCEED STRAIGHT INTO RICHARD CARTE ROAD, DROP OFF AND PICK UP PASSENGERS, TURN BACK INTO RICHARD CARTE ROAD, THEN TURN LEFT INTO QUALITY STREET AND PROCEED STRAIGHT OF DOSTON ROAD TO WENTWORTH HOSPITAL.

	transport Department: Transport Province of KwaZulu-Natal		GAZETTE LGKZNG12-2018-JUL REGION: ALL
1)	Application Number: APP0099950	2)	Gazette Number: LGKZNG12-2018-JUL
3)	Applicant: ME SHANGASE ID NO. 5607120725087 Association: KWAMAKHUTHA UTD TAXI OWNERS ASSOCIATION	4)	Applicant Address: P O BOX 183 UMBONGITWINI DURBAN KWA-ZULU NATAL 4126
5)	Existing Licence Holder: TS SHANGASE ID NO. 5503315428084	6)	Existing Licence Holder Address: P O BOX 11462 UMZINTO KWAZULU NATAL KWA-ZULU NATAL 4200
7)	Type of application: RENEWAL AND DECEASED TRANSFER	8)	Operating Licence Number: LGKZN1103000263
9)	Vehicle Type: MINIBUS	10)	1 X 13 (SEATED) + 0 (STANDING)
11)	Region: NINGIZMU 1		
12.1	.FROM KWAMAKHUTHA TAXI RANK MTHAMBO RO RIGHT TO SECTION 9,10,11 TURN LEFT TO KWAM SIFISO SUPERMARKET TO KWAMAKHUTHA COM KWAMAKHUTHA SPORTS GROUND PROCEED TO TURN RIGHT USING SOMPUKANE ROAD TO TIOX SCHOOL, ZUZUMQHUELE HIGH SCHOOL, PASSIN LEFT INTO OLD MAIN ROAD, LEFT INTO PARDY F ROAD, ISIPINGO, AND RETURN ALONG THE SAM	AKHUTH PREHEN SECTIC IDE, EZII IG EKUH ROAD AN	HA COMPREHENSIVE HIGH SCHOOL PASSING NSIVE HIGH SCHOOL PASSING ON 19,20,21,22,23 PASSING GOSPEL CHURCH MBOKODWENI PASSING KUSAKUSA PRIMARY ILENGI HOSPITAL, ORIENT PRIMARY SCHOOL D PROCEED TO THE TAXI RANK IN PARDY
12.2	FROM KWAMAKHUTHA TAXI RANK TO POINTS W NO PICKING UP OR SETTING DOWN OF PASSEN		
12.3	FROM WADE ROAD EZIMANGWENI TURN RIGHT SUPERMARKET THEN TURN RIGHT M35, PASSIN TIOXIDE, EKHLENGENI HOSPITAL, ORIENT PRIM/ PARDY ROAD TAXI RANK DIRECT AND RETURN.	G KWAM	AKHUTHA CEMETERY, KWAMBONWA,
12.4	FROM KWAMAKHUTHA TAXI RANK, MTHAMBO RO (M35), TURN TO AMANZIMTOTI ROAD TURN LEFT LEFT TO LAVENDER GATE DRIVE TO INDUSTRIA SAME ROUTE IN REVERSE.	TO M37	PROCEED TO MOSS KOLNICK ROAD TURN

GAZETTE transport Department: LGKZNG12-2018-JUL Transport **REGION: ALL** Province of KwaZulu-Natal 1) Application Number: APP0099951 2) Gazette Number: LGKZNG12-2018-JUL Applicant: ME SHANGASE 3) 4) Applicant Address: ID NO. 5607120725087 183 UMBONGITWINI Association: UMNGENI TAXI ASSOCIATION AMANZIMTOTI DURBAN **KWA-ZULU NATAL** 4126 **Existing Licence Holder Address:** Existing Licence Holder: TS SHANGASE 5) 6) ID NO. 5503315428084 P O BOX 11462 UMZINTO KWAZULU NATAL KWA-ZULU NATAL 4200 Operating Licence Number: LKNKZN0144482 Type of application: RENEWAL AND DECEASED 8) 7) TRANSFER 9) Vehicle Type: MINIBUS 10) 1 X 15 (SEATED) + 0 (STANDING) 11) Region: DURBAN CENTRAL 12.1 Forward Journey: Start-Market Road, right into Leopold street, right into Warwick Avenue, right into Alice Street, left into Albert Street, into Umngeni Road, right into intersite Avenue, right into Kozi place and return. 12.2 Return Journey: From Kozi place, left into intersite Avenue, left into Umngeni Road, into Soldiers Way, right into Queen Street, right into Russel street, left into Loepold Street, right into Warwick Avenue, right into Alice Street, right into Market Road , and proceed to the taxi Rank on Market Road. 12.3 **Return Journey:** Old North Coast Road, left into North Coast Road, into Umngenu Road, into Soldiers Way, right into Queen street, right into Russel street, left into Leopold Street, right into Warwick Avenue right into Alice street, right into Market Road, and proceed to the Taxi Rank on Market Road 12.4 Foward Journey: Start - Market road, right into Leopold street, right into Warwick Avenue, right into Alice Street, left into Albert Street, into Umngeni Road, into North Coast Road, right into Old North Coast Road and return.

		transport Department: Transport Province of KwaZulu-Natal		GAZETTE LGKZNG12-2018-JUL REGION: ALL
1)	Application	Number: APP0099224	2)	Gazette Number: LGKZNG12-2018-JUL
3)	Applicant: M ID NO. 59093 Association: ASSOCIATIC	805719087 QADI-NYUSWA TAXI OWNERS	4)	Applicant Address: P O BOX 452 BOTHA'S HILL PINETOWN KWA-ZULU NATAL 3660
5)	Existing Lice ID NO. NOT	ence Holder: NOT APPLICABLE APPLICABLE	6)	Existing Licence Holder Address: NOT APPLICABLE
7)	Type of appl	ication: NEW OPERATING LICENCE	8)	Operating Licence Number: LKNKZN0113817
9)	Vehicle Type	: MINIBUS	10)	1 X 15 (SEATED) + 0 (STANDING)
11)	Region: DUF	RBAN WEST		
12.1	MLAMBO OLD MAII KEARSNE RANK IN GILLETS,	, MKHIZWANE, EZITHOLENI, MATHEBETHU N ROAD PASS VALLEY TRUST, QADI EXTE EY COLLEGE, INTO MKHIZE ROAD, ASSAG INANDA ROAD, RETURN TO THE M13, PAS	J, MNA NSION AY RO S POL NTRE,	PROCEED ALONG THE M13 THROUGH FIELD'S
				OCEED TO ANDERSON STREET TAXI RANK E ROUTE IN THE OPPOSITE DIRECTION.
	KYALAMI BACK IN	ROAD, CIRCUIT ROAD, MALCOLM ROAD, TO RICHMOND ROAD, INTO OLD MAIN ROA IK AND RETURN TO THE STARTING POINT	CLARK AD, LE	RD ROAD, HILLCLIMB ROAD, SUZUKA ROAD, K ROAD, MOSS ROAD, ALEXANDER ROAD, FT INTO ANDERSON STREET INTO ANDERSON IG THE SAME ROUTE IN THE OPPOSITE

			transport Department: Transport Province of KwaZulu-Natal			GAZETTE LGKZNG12-2018-JUL REGION: ALL
1)	Арр	lication N	lumber: APP0099957	2)	Gazette Number: LG	KZNG12-2018-JUL
3)	ID N Ass	IO. 56071	E SHANGASE 20725087 KWAMAKHUTHA UTD TAXI OWNERS N	4)	Applicant Address: P O BOX 183 UMBONGITWINI DURBAN KWA-ZULU NATAL 4126	
5)			nce Holder: TS SHANGASE 15428084	6)	Existing Licence Hol P O BOX 11462 UMZINTO KWAZULU NATAL KWA-ZULU NATAL 4200	der Address:
7)	Тур	e of appli	cation: DECEASED TRANSFER	8)	Operating Licence N	umber: LKNKZN0118009
9) 11)		icle Type ion: NINC	: NOT AVAILABLE GIZMU 1	10)	1 X 13 (SEATED) + 0	(STANDING)
12.1	 APPROVED ROUTES KWAMAKHUTHA UNITED TAXI OWNERS ASSOCIATION From Kwamakhutha Taxi Rank Mthambo Road passing Kwamakhutha Waste Water turn right to section 9,10,11 turn left to Kwamakhutha Comprehensive High School passing Sifiso Supermarket to Kwamakhutha to Kwamakhutha Comprehensive High School passing Kwamakhutha Sports Ground proceed to section 19,20,21,22,23 passing Gospel Church turn right using Sompukane Road to Tioxide, Ezimbokodweni passing Kusakusa Primary School, Zuzumqhuele High School, passing Ekuhlengi Hospital, Orient Primary School left in Old Main Road, left into Pardy Road and proceed to the Taxi Rank in Pardy Road, Isipingo, and return along the same route in reverse. 				arket to Kwamakhutha to ceed to section zimbokodweni passing ent Primary School left into	
12.2	2 2. From Wade Road Ezimangweni turn right to Adams Road straight to Woodhouse Supermarket then turn right M35, passing Kwamakhutha Cemetery, Kwambonwa, Tioxide, Ekhlengeni Hospital, Orient Primary School in Lotus Park straight to Isipingo Pardy Road Taxi Rank direct and return.					
12.3	ļ	Amanzimte	wamakhutha Taxi Rank, Mthambo Road to Kw oti Road turn left to M37 proceed to Moss Koln e Factory and return along the same route in r	ick Ro	ad turn left to Lavender	

	ALL DE LA LEVEL		transport Department: Transport Province of KwaZulu-Natal		GAZETTE LGKZNG12-2018-JU REGION: ALL	L
1)	Ар	plication N	lumber: APP0099958	2)	Gazette Number: LGKZNG12-2018-JUL	
3)	ID I Ass	NO. 56071	KWAMAKHUTHA UTD TAXI OWNERS	4)	Applicant Address: P O BOX 183 UMBONGITWINI DURBAN KWA-ZULU NZTAL 4126	
5)		sting Lice NO. 55033	nce Holder: TS SHANGASE 15428084	6)	Existing Licence Holder Address: P O BOX 11462 UMZINTO KWAZULU NATAL KWA-ZULU NATAL 4200	
7)	Тур	oe of appli	cation: DECEASED TRANSFER	8)	Operating Licence Number: LKNKZN0129	580
9)			: NOT AVAILABLE	10)	1 X 13 (SEATED) + 0 (STANDING)	
11)		gion: NINC	GIZMU 1			
12.1 12.2 12.3	KWAMAKHUTHA UNITED TAXI OWNERS ASSOCIATION 1. From Kwamakhutha Taxi Rank Mthambo Road passing Kwamakhutha Waste Water turn right to section 9,10,11 turn left to Kwamakhutha Comprehensive High School passing Sifiso Supermarket to Kwamakhutha to Kwamakhutha Comprehensive High School passing Kwamakhutha Sports Ground proceed to section 19,20,21,22,23 passing Gospel Church turn right using Sompukane Road to Tioxide, Ezimbokodweni passing Kusakusa Primary School, Zuzumqhuele High School, passing Ekuhlengi Hospital, Orient Primary School left int Old Main Road, left into Pardy Road and proceed to the Taxi Rank in Pardy Road, Isipingo, and return along the same route in reverse.					g ft into the ight
			e Factory and return along the same route		bad turn left to Lavender Gate Drive to Industri e.	al
12.4		FROM A F COLLEGE RIGHT, P/ LEFT TO THE BRIG KINGSWA TAXI RAN FROM AB LEFT INT(ONLY) BA INTO ALIO STREET,	ON THE LEFT, PASS KWAMAKHUTHA ASS KWAMAKHUTHA SERVICE STATIO JOIN M37 PASS SOUTHGATE INDUSTR DE PASS MOSSKOLNIK ON RAMP TUR Y HOSPITAL) TURN LEFT IN TO OPPEN K IN ABOURTOWN. OURTOWN MALL TURN LEFT INTO ABO D M4 FREEWAYNORTH BOUND, PROCI CK TO FREEWAY, TURN LEFT INTO MO CE STREET, RIGHT INTO GREY STREET LEFT INTO ALEXANDRA STREET, AND IE SAME ROUTE.	UTHA TUR CLINICON N ON THE IAL AREA N LEFT TO NHEIMER I OUR ROAE EED AND OORE ROA T, RIGHT II	URTOWN RN RIGHT INTO M14N, PASS COASTAL N THE RIGHT, PASS KWASHABALALA ON T E LEFT, TURN RIGHT INTO MASON ROADTI PROCEED TO CROSS THE FREEWAY OVE O JOIN KINGSWAY ROAD (PROCEED TO P ROAD AND PROCEED STRAIGHT IN TO TH D, TURN RIGHT INTO DICKENS ROAD, TUR TURN LEFT INTO JACOBS OFF RAMP (DRO AD, RIGHT INTO WARWICK AVENUE, RIGH NTO SMITH STREET, RIGHT INTO RUSSEL D TO THE TAXI RANK IN NO: 108 AND RETU	URN ER PASS IE RN OP IT

			transport Department: Transport Province of KwaZulu-Natal			GAZETTE LGKZNG12-2018-JUL REGION: ALL
1)	Арр	lication N	lumber: APP0099959	2)	Gazette Number: LG	KZNG12-2018-JUL
3)	ID N Ass	IO. 56071	E SHANGASE 20725087 KWAMAKHUTHA UTD TAXI OWNERS N	4)	Applicant Address: P O BOX 183 UMBONGITWINI DURBAN KWA-ZULU NATAL 4126	
5)			nce Holder: TS SHANGASE 15428084	6)	Existing Licence Hol P O BOX 11462 UMZINTO KWAZULU NATAL KWA-ZULU NATAL 4200	der Address:
7)	Тур	e of appli	cation: DECEASED TRANSFER	8)	Operating Licence N	umber: LKNKZN0119986
9)	Veh	icle Type	: NOT AVAILABLE	10)	1 X 13 (SEATED) + 0	(STANDING)
11)	Reg	jion: NING	GIZMU 1			
12.1	,				arket to Kwamakhutha to ceed to section Ezimbokodweni passing ient Primary School left into	
12.2	I	M35, pass	ade Road Ezimangweni turn right to Adams R ing Kwamakhutha Cemetery, Kwambonwa, Tiu straight to Isipingo Pardy Road Taxi Rank dir	oxide,	Ekhlengeni Hospital, O	
12.3		Amanzimto	vamakhutha Taxi Rank, Mthambo Road to Kw oti Road turn left to M37 proceed to Moss Koln e Factory and return along the same route in r	ick Ro	ad turn left to Lavender	

	transport Department: Transport Province of KwaZulu-Natal		GAZETTE LGKZNG12-2018-JUL REGION: ALL
1)	Application Number: APP0099955	2)	Gazette Number: LGKZNG12-2018-JUL
3)	Applicant: ME SHANGASE ID NO. 5607120725087 Association: KWAMAKHUTHA UTD TAXI OWNERS ASSOCIATION	4)	Applicant Address: P O BOX 183 UMBONGITWINI DURBAN KWA-ZULU NATAL 4126
5)	Existing Licence Holder: TS SHANGASE ID NO. 5503315428084	6)	Existing Licence Holder Address: P O BOX 11462 UMZINTO KWAZULU NATAL KWA-ZULU NATAL 4200
7)	Type of application: DECEASED TRANSFER	8)	Operating Licence Number: LGKZN1103000379
9)	Vehicle Type: MINIBUS	10)	1 X 15 (SEATED) + 0 (STANDING)
11)	Region: NINGIZMU 1		
12.1	.FROM KWAMAKHUTHA TAXI RANK MTHAMBO RO RIGHT TO SECTION 9,10,11 TURN LEFT TO KWAM/ SIFISO SUPERMARKET TO KWAMAKHUTHA COM KWAMAKHUTHA SPORTS GROUND PROCEED TO TURN RIGHT USING SOMPUKANE ROAD TO TIOXI SCHOOL, ZUZUMQHUELE HIGH SCHOOL, PASSING LEFT INTO OLD MAIN ROAD, LEFT INTO PARDY RO ROAD, ISIPINGO, AND RETURN ALONG THE SAME	AKHUTH PREHEN SECTIC DE, EZI G EKUH DAD AN	HA COMPREHENSIVE HIGH SCHOOL PASSING NSIVE HIGH SCHOOL PASSING ON 19,20,21,22,23 PASSING GOSPEL CHURCH MBOKODWENI PASSING KUSAKUSA PRIMARY ILENGI HOSPITAL, ORIENT PRIMARY SCHOOL D PROCEED TO THE TAXI RANK IN PARDY
12.2	FROM WADE ROAD EZIMANGWENI TURN RIGHT T SUPERMARKET THEN TURN RIGHT M35, PASSING TIOXIDE, EKHLENGENI HOSPITAL, ORIENT PRIMA PARDY ROAD TAXI RANK DIRECT AND RETURN.	KWAM	AKHUTHA CEMETERY, KWAMBONWA,
12.3	FROM KWAMAKHUTHA TAXI RANK, MTHAMBO RO (M35), TURN TO AMANZIMTOTI ROAD TURN LEFT LEFT TO LAVENDER GATE DRIVE TO INDUSTRIAL SAME ROUTE IN REVERSE.	то мз7	PROCEED TO MOSS KOLNICK ROAD TURN

	transport Department: Transport Province of KwaZulu-Natal		GAZETTE LGKZNG12-2018-JUL REGION: ALL
1)	Application Number: APP0100106	2)	Gazette Number: LGKZNG12-2018-JUL
3)	Applicant: T V KUNENE ID NO. 7902245623087 Association: BABANANGO TAXI ASSOCIATION	4)	Applicant Address: P.O. BOX 29 BABANANGO KWAZULU-NATAL 3850
5)	Existing Licence Holder: NOT APPLICABLE ID NO. NOT APPLICABLE	6)	Existing Licence Holder Address: NOT APPLICABLE
7)	Type of application: NEW OPERATING LICENCE	8)	Operating Licence Number: NOTAVAILABLE
9)	Vehicle Type: MINIBUS	10)	1 X 15 (SEATED) + 0 (STANDING)
11)	Region: ZULULAND		
12.1	MAHLABATHINI FROM BABANANGO TAXI RANK, A INTO ULUNDI AND PROCEED ONTO P52/1 TO ITS RETURN ALONG THE SAME ROUTE EITHER DIRE	JUNCTIO	ON WITH P244/-1 TO MAHLABATHINI AND

		transport Department: Transport Province of KwaZulu-Natal		GAZETTE LGKZNG12-2018-JUL REGION: ALL
1)	Application	Number: APP0100160	2)	Gazette Number: LGKZNG12-2018-JUL
	Applicant: C ID NO. 60050 Association: ASSOCIATIO)56114088 : UMLAZI NORTH TAXI OWNERS	4)	Applicant Address: B1519 UMLAZI TOWNSHIP UMLAZI 4066
	Existing Lice ID NO. 51120	ence Holder: JR KHOZA 035595089	6)	Existing Licence Holder Address: P3 UMLAZI T/SHIP P O UMLAZI DURBAN KWA-ZULU NATAL 4004
		ication: NORMAL TRANSFER	8)	Operating Licence Number: LGKZN1203000674
	Vehicle Type		10)	1 X 13 (SEATED) + 0 (STANDING)
<u> </u>	Region: NIN			
12.1	INTO KIN TURN LE APPROVI ROAD BA	G DINGANE LEFT INTO SIBUSISO MDAKA FT INTO PRINCE MCWAYIZENI AND TURN ED TAXI RANK AT ALEXANDRA ROAD, LEF	NE ROA I LEFT I FT INTC	IDE ALONG SOKESIMBONE ROAD, TURN LEFT AD BECOMING ROAD R1902, PICK AND 'DROP, NTO ISIPINGO OLD MAIN ROAD LEFT TO O CHURCH LANE, TURN RIGHT INTO NWABI D TO UMLAZI TAXI RANK ALONG THE SAME
12.2	THE MUN AREAS W WHO ARE PROPER WHICH M OTHER C THE PICK OF SUCH OFF STR OCCUPY DOWN DO	IICIPALITY FOR SUCH PURPOSES2. NO P /HICH DO NOT FALL UNDER THE JURISDI E BEING CONVEYED DIRECTLY TO THE S TY IS NOT PERMITTED WITHOUT THE WR IUST BE SUPPLIED TO THE BOARD.4. WIT OPERATORS ON A COMMON ROUTE AS C (ING UP OR SETTING DOWN OF PASSEN) I AGREEMENT MUST BE SUPPLIED TO TH EET, ONLY THE TAXIS THAT CAN BE ACC THE RANK. EXCESS VEHICLES MUST HO	ICK UP CTION TARTIN THOUT H ONTEM GERS O IE BOAF OMMOI	ND DROPPED OFF IN AREAS DESIGNATED BY OF PASSENGERS WILL BE EFFECTED IN OF THE ASSOCIATION SAVE PASSENGERS IG POINT3. ENTRY OR RANKING ON PRIVATE PERMISSION OF THE LANDLORD, A COPY OF HAVING ENTERED INTO AN AGREEMENT WITH IPLATED SECTION 88(2)(B) OF ACT 22 OF 2000, IN SUCH ROUTE IS NOT PERMITTED. A COPY RD.5. AT RANKS, WHETHER ON STREET OR DATED IN THE DEMARCATED AREA MAY SEWHERE.6. NO PICKING UP OR SETTING 5 ALONG THE WESTERN FREEWAY (N3) AND
12.3	KING DIN R1902 PIO MEMORIA MOORE F ALONG V SHEPSTO	IGANE BORABORA TURN AROUND TO KIN CK N' DROP LEFT INTO MANGOSUTHU HI AL HOSPITAL, BACK TO MANGOSUTHU HI ROAD RIGHT INTO WARWICK AVENUE, TL VEST STREET RIGHT INTO POINT ROAD F	NG DING GH WAY IGHWAY JRN RIG RIGHT IN IGHT IN	IDE INTO SOKESIMBONE ROAD LEFT INTO GANE, LEFT INTO SIBUSISO MDAKANE ROAD Y PICK 'N DROP LEFT INTO PRINCE MSHIYENI Y, LEFT INTO R102, RIGHT INTO M4, LEFT INTO GHT TO WEST STREET DROP PASSENGERS NTO FISHER STREET, RIGHT INTO ITO FIELD STREET, LEFT INTO QUEEN STREET
	FROM QL	JEEN STREET, RIGHT INTO RUSSELL STR ROAD, INTO THE SERVICE ROAD BEHINE		EFT INTO LEOPOLD STREET, LEFT INTO NGLISH MARKET, AND PROCEED TO THE TAXI
	RETURN			
	INTO MAI		INTO M	. STREET, LEFT INTO LEOPOLD STREET, LEFT MOORE ROAD, INTO INKOSI ALBERT LUTHULI ORWARD ROUTE IN REVERSE.
	INTO MO THE FOR	ORE ROAD, INTO INKOSI ALBERT LUTHUI	LI FREE NG UP (TREET, RIGHT INTO WILLIAMS ROAD, LEFT WAY (M4), AND PROCEED TO UMLAZI ALONG OF PASSENGERS IN THE CBD ON THE INWARD DURNEY.



Province of KwaZulu-Natal

Department:

Transport

GAZETTE

REGION: ALL

12.4 FROM APPROVED TAXI RANK UMLAZI STATION NORTH SIDE SOKESIMBONE ROAD, LEFT INTO KING DINGANE, BORABORA TURN TO KING DINGANE INTO SIBUSISO MDAKANE ROAD BECOMING ROAD R1902, PICK 'N DROP, JOINING SOUTH COAST ROAD, EDWIN SWALES VC DRIVE, M7 RIGHT INTO SARNIA ROAD PASS ROSSBURGH, RIGHT TURN UMBILO ROAD RIGHT TURN GALE STREET TURN RIGHT INTO DALTON ROAD TO APPROVED TAXI STOP IN DALTON ROAD. RETURN. FROM DALTON ROAD, TURN RIGHT INTO WILLIAMS ROAD, INTO SYDNEY ROAD, INTO SARNIA, UMBILO ROAD, INTO EDWIN SWALES VC DRIVE (M7), RIGHT INTO SOUTH COAST ROAD, INTO MANGOSUTHU HIGHWAY (M30), RIGHT INTO ROAD 1902 INTO SIBUSISO MDAKANE AND PROCEED AS PER FORWARD ROUTE IN REVERSE TO UMLAZI TAXI RANK AT UMLAZI STATION NORTH SIDE 12.5 FROM APPROVED TAXI RANK UMLAZI STATION NORTH SIDE SOKESIMBONE ROAD TURN LEFT KING DINGANE, BORABORA ROAD TURN AROUND BACK INTO KING DINGANE LEFT INTO SIBUSISO MDAKANE ROAD BECOMING ROAD R1902 PICK 'N DROP, TURN LEFT INTO PRINCE MCWAHYENZI AND TURN LEFT INTO ISIPINGO OLD MAIN ROAD, TURN RIGHT INTO RANA ROAD, TURN RIGHT INTO R102 TURN LEFT INTO PROSPECTION INDUSTRIAL AREA, PICK - UP AND SET DOWN AND RETURN TO UMLAZI NORTH TAXI RANK ALONG THE SAME ROUTE IN REVERSE 12.6 FROM APPROVED TAXI RANK UMLAZI STATION NORTH SIDE SOKESIMBONE TURN LEFT KING DINGANE BORABORA TURN AROUND BACK TO KING DINGANE LEFT SIBUSISO MDAKANE ROAD BECOMING ROAD R1902 PICK 'N DROP TURN LEFT MANGOSUTHU HIGHWAY PICK 'N DROP PRINCE MSHIYENI MEMORIAL HOSPITAL TURN LEFT TO R102 UMBILO ROAD, BEREA ROAD AND PROCEED INTO AND ALONG THE WESTERN FREEWAY (N3) TURN LEFT INTO M13 AND TURN LEFT INTO RICHMOND ROAD, TURN RIGHT INTO ALEXANDRA ROAD, CLARK ROAD RIGHT INTO MOSS ROAD RIGHT INTO ALEXANDRA ROAD TO APPROVED TAXI STOP IN SWANFIELD ROAD, WESTMED, AND RETURN ALONG THE SAME ROUTE TO UMLAZI NORTH TAXI RANK IN REVERSE.

1		transport		GAZETTE
Ź	ENT	Department:		
2		Transport		REGION: ALL
	AND ALLER STOR	Province of KwaZulu-Natal		REGION. ALL
1)	Application	Number: APP0100243	2)	Gazette Number: LGKZNG12-2018-JUL
3)	Applicant: M ID NO. 6805 ⁻ Association ASSOCIATIO	145288086 : DURBAN LONG DISTANCE TAXI	4)	Applicant Address: 32 UMNGENI CENTRE 273 UMGENI ROAD DURBAN 4001
5)		ence Holder: NOT APPLICABLE APPLICABLE	6)	Existing Licence Holder Address: NOT APPLICABLE
7)	Type of app	lication: NEW OPERATING LICENCE	8)	Operating Licence Number: NOTAVAILABLE
9)	Vehicle Type	e: MINIBUS	10)	1 X 15 (SEATED) + 0 (STANDING)
11)	Region: DUF	RBAN CENTRAL		
12.	TAXI RAN ROUTE: I UMGENI HARRISM TROY ST JOHANNI RETURN ROUTE: I STREET, HARRISM INTO ALE 2 FROM CA PROCEE KRANSKI	IK NO. 2 DIRECT AND RETURN. FROM CRABBE STREET / OSBORNE STR ROAD, LEOPOLD STREET, INTO AND ALC AITH TO M2 WEST JOHANNESBURG, INTO REET, PLAIN STREET, WANDERERS STR ESBURG AND RETURN. TRIP. FROM WANDERERS STREET TAXI RANK INTO AND ALONG HARROW ROAD, INTO MITH, AND PIETERMARITZBURG TO DURE BERT STREET, UMGENI ROAD INTO CRAI ARTWRIGHT FLATS TAXI RANK, INTO UM D TO N2 AT BALLITO, PROCEED ALONG OP, RIGHT INTO MAIN ROAD KRANSKOP	EET TAX ONG N3 O AND A REET, TC INTO PL O AND AL BAN, INT BBE STF IGENI RO N2 INTO TO KRA	LONG HARROW ROAD, ANDERSON STREET, WANDERERS STREET TAXI RANK AIN STREET, TROY STREET, ANDERSON ONG M2 EAST, INTO AND ALONG N3 PASSING O OLD DUTCH ROAD, ALICE STREET, LEFT REET / OSBORNE STREET TAXI RANK. OAD TURN INTO ARGYLE ROAD AND JOIN M4 AND ALONG R74 BY PASSING STANGER TO NSKOP TAXI RANK AND RETURN.
	AND ALC	NG N2, JOIN M4 AT BALLITO, PROCEED	ALONG I	ID ALONG R74 BY PASSING STANGER, INTO M4 TO DURBAN, RIGHT INTO ARGYLE ROAD, T, RIGHT INTO WARWICK AVENUE, RIGHT INTO IGHT FLATS TAXI RANK.
12.	FROM CA TO N2 AT RETURN RETURN FROM PC DURBAN	ARTWRIGHT FLATS TAXI RANK, INTO UM BALLITO, INTO AND ALONG N2 TO PON ONGOLA TAXI RANK, INTO AND ALONG N , RIGHT INTO ARGYLE ROAD, LEFT INTO RWICK AVENUE, RIGHT INTO ALICE STR	geni RC Gola, T 12, Join 1 Umgen	I RANKS IN PONGOLA DIRECT AND RETURN. DAD, INTO ARGYLE ROAD JOIN M4 PROCEED URNING INTO PONGOLA TAXI RANK AND M4 AT BALLITO, PROCEED ALONG M4 TO II ROAD, RIGHT INTO LEOPOLD STREET, RIGHT FT INTO ALBERT STREET, INTO CARTWRIGHT

		transport Department: Transport Province of KwaZulu-Natal		GAZETTE LGKZNG12-2018-JUL REGION: ALL
12.4	SCHEDU	_E "B"		
	ROUTE 1	В.		
	FROM AP RETURN FORWAR		N TO APPROVED TAXI RANK IN FI	CKSBURG DIRECT AND
	ALONG L ALONG R	EOPOLD STREET INTO AND ALC 711 VIA FOURIESBERG, INTO AI	I RANK INTO AND ALONG UMGEN DNG N3 TO HARRISMITH INTO AN ND ALONG R26 TO FICKSBURG, II NK IN FICKSBURG AND RETURN.	D ALONG R712, INTO AND NTO MC CABE STREET, INTO
	RETURN TRIP.			
	AND ALO AND ALO	NG R26, INTO AND ALONG R711	ITO AND ALONG TOORN STREET VIA FICKSBURG, INTO AND ALON UTCH ROAD, ALICE STREET, LEF	NG R712 TO HARRISMITH INTO
	FROM FIG MAIN ROA N3 TO DU FLATS TA	CKSBURG TAXI RANKTO N3 IN AD RIGHT INTO CROMPTON STF	URN TRIPS TO DURBAN (DROP F TO AND ALONG M13 TO PINETOV REET TO M13, JOIN N3 AT PARAD , ALICE STREET LEFT INTO ALBEI	WN INTO AND ALONG OLD
12.5	_		INTO OSBORNE STREET, INTO F	FIRST AVENUE /
	STAMFOR	RDHILL ROAD INTO ARGYLE RO	AD JOIN M4 PROCEED TO N2 AT ING R618 TO TAXI RANK AT HLAB	BALLITO, INTO AND ALONG N2
	PROCEEL	D ALONG M4 TO DURBAN, RIGH	ONG R618, INTO AND ALONG N2, T INTO ARGYLE ROAD, LEFT INTO K AVENUE, RIGHT INTO ALICE ST REET TAXI RANK.	D UMGENI ROAD, RIGHT INTO
12.6	ROAD, UN R103 AT (MGENI ROAD INTO LEOPOLD ST) OSBORNE STREET INTO FIRST REET, JOIN N3 AND PROCEED AI SMITH AND TURN AT QUEEN STR	LONG N3, FROM N3 ONTO
	COLENSO		EN STREET, INTO N11, INTO AND BAN, INTO OLD DUTCH ROAD, AL BBE STREET TAXI RANK.	
12.7	FROM AP FORWAR		N TO APPROVED TAXI RANK IN M	ANDINI DIRECT AND RETURN
	JOIN M4 I DARNALL	PROCEED TO N2 AT BALLITO, IN TO R102, INTO AND ALONG R1	I RANK INTO UMGENI ROAD TURI ITO AND ALONG N2 UNTIL R245, I 02 TO R258 INTO MANDINI, INTO / IE MANDINI TAXI RANK AND RETU	NTO AND ALONG R245 VIA AND ALONG MAIN ROAD
	RETURN	TRIP.		
	AND ALO ALONG M STREET,	NG R102 VIA DARNALL INTO AN 14 TO DURBAN, RIGHT INTO ARG	AND ALONG MAIN ROAD FROM A D ALONG R245, INTO N2, JOIN M4 GYLE ROAD, LEFT INTO UMGENI F , RIGHT INTO ALICE STREET, LEF	AT BALLITO, PROCEED ROAD, RIGHT INTO LEOPOLD

		transport Department: Transport Province of KwaZulu-Na	_ tal		GAZETTE LGKZNG12-2018-JUL REGION: ALL
12.8	ROAD AN	ABBE STREET TAXI RAN D TURN INTO LEOPOLD ALONG R103, INTO ANE D STREET, VOORTREKKE	STREET, INTO AND ALO ALONG N11 TO NEWCA	NG N3 AND PROCEE STLE, TURN INTO AL	D TO R103 AT COLENSO LLEN STREET, INTO
	STREET,	WCASTLE TAXI RANK IN INTO AND ALONG N11, II INTO OLD DUTCH ROAD	ITO AND ALONG R103, J) STREET, INTO ALLEN), INTO AND ALONG N3 TO
12.9	FROM AP TURN FORWAR	PROVED TAXI RANK IN E D TRIP.	URBAN TO APPROVED	TAXI RANK IN STANG	GER DIRECT AND RE
	JOIN M4,	ROM CARTWRIGHT FLA INTO AND ALONG M4, IN BERT LUTHULI STREET I	TO R214 VIA UMHLALI, J	OIN R102 VIA SHAKA	SKRAAL TURN INTO
	RETURN	TRIP.			
	LUTHULI DURBAN,	INTO ARGYLE ROAD, LE (AVENUE, RIGHT INTO A	VIA SHAKASKRAAL, INT FT INTO UMGENI ROAD	O R214 VIA UMHLÁLI , RIGHT INTO LEOPO	ITO CHIEF ALBERT , INTO AND ALONG M4 TO LD STREET, RIGHT INTO NTO CARTWRIGHT FLATS
12.10	FROM AP	PROVED TAXI RANK IN D	URBAN TO APPROVED	TAXI RANK IN MKUZE	E DIRECT AND RETURN.
	PROCEEL	RTWRIGHT FLATS TAXI I O TO N2 AT BALLITO, INT TO MKUZE TAXI RANK AN	O AND ALONG N2 RIGH		
	RETURN				
	BALLITO, RIGHT IN	UZE TAXI RANK INTO EA PROCEED ALONG M4 TO TO LEOPOLD STREET, R STREET TO CARTWRIGH) DURBAN, RIGHT INTO GHT INTO WARWICK AV	ARGYLE ROAD, LEFT	
12.11	FROM AP RETURN.	PROVED TAXI RANKS IN	DURBAN TO APPROVE	D TAXI RANK IN MELN	IOTH DIRECT AND
	INTO ARC	ABBE STREET TAXI RAN GYLE ROAD JOIN M4 PRC 66 TO MELMOTH, INTO A	CEED TO N2 AT BALLIT	Ó, INTO AND ALONG	E / STAMFORDHILL ROAD N2 TO R66, INTO AND ANK AND RETURN.
	RETURN				
	M4 AT BA ROAD, RI	LMOTH TAXI RANK INTO LLITO; PROCEED ALONG GHT INTO LEOPOLD STR ALBERT STREET, INTO	M4 TO DURBAN, RÍGH EET, RIGHT IN TO WAR	INTO ARGYLE ROAL WICK AVENUE, RIGH	T INTO ALICE STREET,

		4			o	
		transport Department:			GAZE	
		Transport Province of KwaZulu-Nata			LGKZNG12- REGION: AL	
12.12						
12.12	RETURN	PROVED TAXI RANK IN DU	JRBAN TO APPROV	ED TAXI RANK IN G		
	AVENUE ALONG T	D TRIP ROUTE: FROM CRA / STAMFORDHILL ROAD IN HE N2 TO R258, INTO AND _OVU, CONTINUE ALONG I	TO ARGYLE ROAD ALONG R258, INT	JOIN M4 PROCEED O AND ALONG ROAI	TO N2 AT BALLIT D R102 TO MAIN S	O, PROCEED TREET,
	INTO ANE ARGYLE AVENUE,	TRIP ROUTE: FROM GINGI) ALONG R258, INTO N2, JC ROAD, LEFT INTO UMGENI RIGHT INTO ALICE STREE FAXI RANK.	DIN M4 AT BALLITC ROAD, RIGHT INT	, PROCEED ALONG O LEOPOLD STREE	M4 TO DURBAN, I T, RIGHT INTO WA	RIGHT INTO RWICK
12.13	FROM AP RETURN FORWAR	PROVED TAXI RANK IN DU D TRIP.	IRBAN TO APPROV	/ED TAXI RANK IN M	ITUBATUBA DIREC	CT AND
	STAMFOR TO BHOE ROAD, IN	ROM CRABBE STREET TA RDHILL ROAD INTO ARGYL 30ZA ROAD (MTUBATUBA) TO AND ALONG JOHN ROS D RETURN.	E ROAD JOIN M4 F	PROCEED TO N2 AT BHOBOZA ROAD, IN	BALLITO, INTO AN NTO AND ALONG F	ND ALONG N2 RIVERVIEW
	RETURN	TRIP.				
	ROAD, IN JOIN M4 / UMGENI I	ROM MTUBATUBA TAXI R TO AND ALONG RIVERVIE T BALLITO, PROCEED AL ROAD, RIGHT INTO LEOPC LEFT INTO ALBERT STREE	W RÓAD, INTO ANI ONG M4 TO DURBA DLD STREET, RIGH) ALONG BHOBOZA AN, RIGHT INTO ARC I INTO WARWICK AN	ROAD, INTO AND GYLE ROAD, LEFT VENUE, RIGHT INT	ALONG N2, INTO
12.14	FROM AP	PROVED TAXI RANK IN DU	JRBAN TO APPROV	ED TAXI RANK IN N	ONGOMA .	
	FORWAR	D TRIP.				
	STAMFOR ALONG N	ROM CRABBE STREET TA RDHILL ROAD INTO ARGYL 2 TO R66, INTO AND ALON GOMA BY PASSING ULUND	E ROAD AND JOIN G R66 BY PASSING	M4 PROCEED TO N S ESHOWE, INTO AN	I2 AT BALLITO, IN1 ND ALONG R34, TU	O AND
	RETURN	TRIP.				
	INTO ANE ALONG M STREET,	ROM NONGOMA TAXI RAM ALONG R66 BY PASSING 4 TO DURBAN, RIGHT INTO RIGHT INTO WARWICK AV ROAD, TO CRABBE STREE	EŚHOWE, INTO AN O ARGYLE ROAD, I ENUE, RIGHT INTO	ID ALONG N2, JOIN LEFT INTO UMGENI	M4 AT BALLITO, P ROAD, RIGHT INT	ROCEED O LEOPOLD
12.15	ROAD, UN	ABBE STREET TAXI RANK MGENI ROAD INTO LEOPO D, ALONG R103, JOIN N11 AND TURN TO VICTORIA S	LD STREET JOIN N PROCEED TO R693	3 AND PROCEED AL 2 TO DUNDEE INTO	LONG N3 TO R103 AND ALONG R68,	AT
	N11, INTC	CTORIA STREET TAXI RAN) AND ALONG R103, JOIN N ICE STREET, LEFT INTO A	N3 AT COLENSO, IN	ITO AND ALONG N3	TO DURBAN, OLD	DUTCH

		transport		GAZETTE
2X		Department:		
		Transport		REGION: ALL
	STATE STATE	Province of KwaZulu-Natal		
12.16	FROM AP RETURN.		BAN TO APPROVED TAXI RANK IN	BABANANGO DIRECT AND
	PROCEEI		IK INTO UMGENI ROAD TURN INTO ND ALONG THE N2 TO R66, INTO A ANGO AND RETURN.	
	RETURN	TRIP		
	BALLITO; RIGHT IN	PROCEED ALONG M4 TO DU	AND ALONG R68, INTO AND ALONC JRBAN, RIGHT INTO ARGYLE ROAE T INTO WARWICK AVENUE, RIGHT LATS TAXI RANK.), LEFT INTO UMGENI ROAD,
12.17	FROM AP FORWAR		BAN TO APPROVED TAXI RANK IN	VRYHEID DIRECT AND RETURN
	STAMFOR GINGINDI	RDHILL ROAD JOIN M4 PROC LOVU INTO AND ALONG R34	RANK LEFT INTO OSBORNE STRE EED TO N2 AT BALLITO INTO AND VIA MELMOTH AND CONTINUE TO CRET STREET TO VRYHEID TAXI RA	ALONG N2, TO R66 VIA VRYHEID EAST ON R34 JOIN
	RETURN	TRIP.		
	INTO ANE JOIN M4 / UMGENI I) ALONG R34 VIA MELMOTH, AT BALLITO, PROCEED ALON ROAD, RIGHT INTO LEOPOLI	NTO BOCRET STREET, INTO STRET INTO AND ALONG R66 VIA GINGIN IG M4 TO DURBAN, RIGHT INTO AR D STREET, RIGHT INTO WARWICK A , UMGENI ROAD TO CRABBE STRE	DLOVU, INTO AND ALONG N2, RGYLE ROAD, LEFT INTO AVENUE, RIGHT INTO ALICE
	THE RET	REAS DO NOT ALLOW THIS	TRIP IN REVERSE SAVE AND EXCE WHEREUPON THE ROUTE SHALL E S PRESCRIBED BY THE RELEVANT	BE AS CLOSE AS POSSIBLE TO
12.18	ROAD INT	TO ARGYLE ROAD JOIN M4 F	NTO OSBORNE STREET, INTO FIRS ROCEED TO N2 AT BALLITO, INTO WE, INTO HLULUWE TAXI RANK AN	AND ALONG N2 TO R22 AT
	BALLITO; RIGHT IN	PROCEED ALONG M4 TO DU TO LEOPOLD STREET, RIGH	AIN ROAD, INTO AND ALONG R22, II JRBAN, RIGHT INTO ARGYLE ROAD T INTO WARWICK AVENUE, RIGHT D TO CRABBE STREET TAXI RANK), LEFT INTO UMGENI ROAD,
12.19	ROAD INT AND ALO	FO ARGYLE ROAD JOIN M4 F	NTO OSBORNE STREET, INTO FIRS ROCEED TO N2 AT BALLITO, INTO AY), INTO AND ALONG BULLION RO ETURN.	AND ALONG N2 TO R34, INTO
	ALONG R TO DURB RIGHT IN	34 (JOHN ROSS HIGHWAY), AN, RIGHT INTO ARGYLE RO	O KRUGER RAND ROAD, INTO ANE INTO AND ALONG N2, JOIN M4 AT E DAD, LEFT INTO UMGENI ROAD, RIC IT INTO ALICE STREET, LEFT INTO NK.	BALLITO, PROCEED ALONG M4 GHT INTO LEOPOLD STREET,

-

		transport Department: Transport Province of KwaZulu-Natal	GAZETTE LGKZNG12-2018-JUL REGION: ALL
12.20	FROM AP RETURN.	PROVED TAXI RANK IN DURBAN TO APPROVE	ED TAXI RANKS IN EMPANGENI DIRECT AND
	ROAD INT AND ALO		
	RETURN		
	AND ALO ALONG M STREET,	NG R66 BY PASSING GINGINDLOVU, INTO AND	EFT INTO UMGENI ROAD, RIGHT INTO LEOPOLD
	ROAD INT	O ARGYLE ROAD JOIN M4 PROCEED TO N2 A	TREET, INTO FIRST AVENUE / STAMFORDHILL AT BALLITO, INTO AND ALONG N2 TO R66, INTO O ALONG R102, INTO AND ALONG TANNER ROAD D RETURN.
	RETURN		
	ALONG R DURBAN, WARWICI	66 BY PASSING GINGINDLOVU, INTO N2, JOIN RIGHT INTO ARGYLE ROAD, INTO UMGENI RO	ANNER ROAD, INTO AND ALONG R102, INTO AND I M4 AT BALLITO, PROCEED ALONG M4 TO OAD, RIGHT INTO LEOPOLD STREET, RIGHT INTO INTO ALBERT STREET, INTO UMGENI ROAD TO
12.21	DURBAN	METRO TO WELKOM.	
	ALONG LI BETHLEH	ALONG POWER ROAD TO CONSTANTIA / MO	
	RETURN	TRIP.	
	ROAD, IN ALONG N	TO AND ALONG R73 VIA VIRGINIA, INTO AND A 5 VIA SENEKAL AND BETHLEHEM, INTO HARR	A / MOTHUSI ROAD, INTO AND ALONG POWER ALONG R70 VIA VENTERSBERG, INTO AND RISMITH, INTO AND ALONG N3 TO DURBAN, INTO STREET, INTO CARTWRIGHT FLATS TAXI RANK.
	ALTERNA	TIVELY: VIA PINETOWN ON RETURN TRIPS TO	O DURBAN (DROP PASSENGERS ONLY).
	RIGHT IN	ELKOMTO N3 INTO AND ALONG M13 TO PINE TO CROMPTON STREET TO M13, JOIN N3 AT F INTO OLD DUTCH ROAD, ALICE STREET TO CA	PARADISE VALLEY INTO AND ALONG N3 TO
	NB: RETU THE RETU IN CITY A		E SAVE AND EXCEPT WHERE ONE WAY STREETS IE ROUTE SHALL BE AS CLOSE AS POSSIBLE TO Y THE RELEVANT LOCAL AUTHORITY.

		transport Department: Transport Province of KwaZulu-Natal	GAZETTE LGKZNG12-2018-JUL REGION: ALL
12.22	FROM AP FORWAR	PROVED TAXI RANK IN DURBAN TO APPROVED TAXI RANK IN QWAQ D TRIP.	WA DIRECT AND RETURN
	LEOPOLD	FROM CARTWRIGHT FLATS TAXI RANK INTO AND ALONG UMGENI RO O STREET, INTO AND ALONG N3 TO HARRISMITH FROM HARRISMITH 157 TO PHUTHADITJABA INTO AND ALONG MAMPOI STREET TO QWAO	ALONG R712, INTO AND
	ALTERNA	ATIVELYINTO AND ALONG N3 TO R74, INTO AND ALONG R74, TO R7 TO AND ALONG R57 TO PHUTHADITJABA, MAMPOI STREET TO QWAQ	
	RETURN	TRIP.	
	AND ALO	FROM QWAQWA TAXI RANK INTO AND ALONG MAMPOI STREET, INTO NG R712 TO HARRISMITH, INTO AND ALONG N3 TO DURBAN, INTO OI LEFT INTO ALBERT STREET, INTO CARTWRIGHT FLATS TAXI RANK.	
	ALTERNA	TIVELY: VIA PINETOWN ON RETURN TRIPS TO DURBAN (DROP PASS	SENGERS ONLY).
	ROAD RIG TO DURB FLATS TA	WAQWA TAXI RANKTO N3 INTO AND ALONG M13 TO PINETOWN INT GHT INTO CROMPTON STREET TO M13, JOIN N3 AT PARADISE VALLE BAN INTO OLD DUTCH ROAD, ALICE STREET LEFT INTO ALBERT STRE AXI RANK.	Y INTO AND ALONG N3
12.23		ENGERS TO BE PICKED UP IN PINETOWN. RABBE STREET TAXI RANK, INTO OSBORNE STREET, INTO FIRST AVE	
12.20	ROAD INT	TO ARGYLE ROAD AND JOIN M4 PROCEED TO N2 AT BALLITO, INTO A D ALONG R66 BY PASSING ESHOWE, INTO AND ALONG R34, RIGHT IN INTO PRINCESS MAGOGO STREET TO ULUNDI TAXI RANK AND RETU	ND ALONG N2 TO R66, ITO AND ALONG R66 TO
	R34, INTO PROCEEL	UNDI TAXI RANK INTO PRINCESS MGOGO STREET, INTO AND ALONO O AND ALONG R66 BY PASSING ESHOWE, INTO AND ALONG N2, JOIN D ALONG M4 TO DURBAN, RIGHT INTO ARGYLE ROAD, LEFT INTO UM O STREET, RIGHT INTO WARWICK AVENUE, RIGHT INTO ALICE STREE INTO UMGENI ROAD TO CRABBE STREET TAXI RANK.	M4 AT BALLITO, IGENI ROAD, RIGHT INTO
12.24	DURBAN	CBD TO GINGINDLOVU.	
	FROM AP RETURN.	PROVED TAXI RANK IN DURBAN TO APPROVED TAXI RANK IN GINGI	NDLOVU DIRECT AND
	AVENUE/ ALONG T	FROM CRABBE STREET TAXI RANK, INTO OSBORNE STREET, INTO FI STAMFORDHILL ROAD INTO ARGYLE ROAD JOIN M4 PROCEED TO N2 HE N2 TO R258, INTO AND ALONG R258, INTO AND ALONG ROAD R10 LOVU, CONTINUE ALONG MAIN STREET TO GINGINDLOVU TAXI RANK	2 AT BALLITO, PROCEED 2 TO MAIN STREET,
	RETURN	TRIP.	
	AT BALLI RIGHT IN	FROM GINGINDLOVU TAXI RANK INTO MAIN STREET, INTO AND ALON ITO; PROCEED ALONG M4 TO DURBAN, RIGHT INTO ARGYLE ROAD, L TO LEOPOLD STREET, RIGHT INTO WARWICK AVENUE, RIGHT INTO A STREET, INTO UMGENI ROAD TO CRABBE STREET TAXI RANK.	EFT INTO UMGENI ROAD,

		transport Department: Transport Province of KwaZulu-Natal		GAZETTE LGKZNG12-2018-JUL REGION: ALL
12.25	FROM AP	PROVED TAXI RANK IN DUR	BAN TO APPROVED TAXI RANK IN ESH	OWE DIRECT AND RETURN.
	STAMFOF N2 TO R6	RDHILL ROAD INTO ARGYLE	EFT INTO OSBORNE STREET INTO FIR ROAD JOIN M4 PROCEED TO N2 AT BA ESHOWE, INTO AND ALONG JOHN RO ANK AND RETURN.	LLITO, CONTINUE ALONG
	RETURN			
	ALONG R ARGYLE F	66, INTO AND ALONG N2, JC ROAD, LEFT INTO UMGENI F RIGHT INTO ALICE STREET	BORNE ROAD, INTO AND ALONG JOHN F NN M4 AT BALLITO, PROCEED ALONG M ROAD, RIGHT INTO LEOPOLD STREET, R LEFT INTO ALBERT STREET, UMGENI F	4 TO DURBAN, RIGHT INTO
12.26	DURBAN	TO STANDERTON.		
	BECOMES RAMP AN N11, INTC TAMBO S BECOMES	S INGUCE, RIGHT DAVID WE D TURN RIGHT TO R103, PA) LYELL STREET, LYELL STR TREET, PASS VOLKSRUST,	EFT TO FIRST AVENUE, BECOMES EPS BSTER (LEOPOLD STREET), INTO N3, P SS COLENSO, PASS ROOSBOM OFF RA EET BECOMES N11, PASS NEWCASTLE RIGHT TO GOVAN MBEKI DRIVE, INTO R EET, RIGHT TO BURGER STREET INTO E EET TAXI RANK.	ASS MOOI RIVER OFF MP AND TURN RIGHT TO , LEFT TO ADELADE 23 PASS PERDEKOP, R23
	RETURN	ROUTE.		
	STREET, TO R103, BEFORE (LEFT TO R23, RIGHT TO ADI PASS ROOSBOM AND COLE ON N3, LEFT TO OLD DUTCH	URGER STREET, INTO MONANI MASIYE ELADE TAMBO STREET, LEFT TO N11 O INSO OFF RAMP AND LEFT TO N3, PASS I ROAD, INTO JOHANNES NKOSI (ALICE INGENI ROAD, LEFT TO CRABBE STREE	FF RAMP AND TURN LEFT S ALL PLACES MENTIONED STREET), LEFT TO
12.27	DURBAN	TO WITBANK.		
	BECOMES RAMP AN N11, INTC CHARLES	S INGUCE, RIGHT DAVID WE D TURN RIGHT TO R103, PA D LYELL STREET, LYELL STR TOWN, PASS VOLKSRUST,	EFT TO FIRST AVENUE, BECOMES EPS BSTER (LEOPOLD STREET), INTO N3, P SS COLENSO, PASS ROOSBOM OFF RA EET BECOMING N11, PASS LADYSMITH PASS AMERSFORT, PASS ERMELO, PAS , RIGHT TO BEAUTY AVENUE, TO DUVA	ASS MOOI RIVER OFF MP AND TURN RIGHT TO I, PASS NEWCASTLE, PASS SS HENDRINA, LEFT TO
	RETURN	ROUTE.		
	TO N17, F RAMP AN	RIGHT TO M35, INTO N11 OFI D LEFT TO N3, LEFT TO OLD	K, LEFT TO BEAUTY STREET, LEFT TO F F RAMP AND LEFT TO R103, PASS ROOS DUTCH ROAD, INTO JOHANNES NKOS MNGENI ROAD, LEFT TO CRABBE STREE	SBOM AND COLENSO OFF I (ALICE STREET), LEFT TO
12.28	DURBAN	TO VEREENIGING		
	BECOMES PASS MO GENERAL RETURN	S INGUCE, RIGHT DAVID WE OI RIVER, PASS HARRISMIT - HERTZOG STREET, LEFT T ON THE SAME ROUTE.	EFT TO FIRST AVENUE, BECOMES EPS BSTER (LEOPOLD STREET), INTO N3, P H, PASS WARDEN, LEFT TO R54, LEFT 1 O UNION STREET, TO VEREENIGING TA	ASS PIETERMARITZBURG, TO R42, RIGHT TO
	RETURN			
	ABOVE M	ENTIONED PLACES THAT A	022), RIGHT TO GENERAL HERTZOG, RIG RE ON THE N3 AND THEN LEFT TO OLD EFT TO INGUCE (ALBERT STREET), INT	DUTCH ROAD, INTO

		transport Department: Transport Province of KwaZulu-Natal		GAZETTE LGKZNG12-2018-JUL REGION: ALL
1)	Application N	umber: APP0100296	2)	Gazette Number: LGKZNG12-2018-JUL
3)	Applicant: Z ID NO. 62111 Association:		4)	Applicant Address: OHLANGE 258 INANDA DURBAN KWA-ZULU NATAL 4309
5)	Existing Lice ID NO. NOT A	nce Holder: NOT APPLICABLE APPLICABLE	6)	Existing Licence Holder Address: NOT APPLICABLE
7)	Type of appli	cation: NEW OPERATING LICENCE	8)	Operating Licence Number: NOTAVAILABLE
9)	Vehicle Type	: OTHER	10)	1 X 6 (SEATED) + 0 (STANDING)
11)	Region: DUR	BAN WEST		
12.1	6:07AM AI AT 6:11AN TO SETH AND ON 1 ROAD AN SCHOOL TO INANE MNGADI S PROCEEL ROAD AN	ND PROCEED ON THE SAME ROAD BUT I, PROCEED TO BONGANI BIYELA ROA MOKIM PLACE TO JOIN HLAHLASE ZUM THE SAME ROAD PICK UP AT 437 OHLAI D PASS EKUPHAMENI AND TAKE THE L AT 6:33AM AND PICK UP, PROCEED A B DA MAIN ROAD PASS DUBE VILLAGE MA STREET AND JOIN JUBA BLOSE STREE	T DIFFERE D AND PIO MA ROAD NGE AT 6 EFT AT K BIT ON TH ALL AND T T PROCEI N PHOEN	O MY FIRST PICK UP AT 1394 OHLANGE AT ENT HOUSE AT 1408 OHLANGE AND PICK UP CK UP AT 222 OHLANGE AT 6:17AM, PROCEED AND PICK UP AT 494 OHLNAGE AT 6:21AM :23AM THEN PROCEED TO JOIN INANDA MAIN WAMAWULA STOP NEAR TO SHEME PRIMARY E SAME PLACE AND PICK UP THEN GO BACK TAKE LEFT AT BAMBAYI TO JOIN XOLANI ED AND JOIN STONEHAM AVENUE ROAD IX HIGHWAY PROCEED TO JOIN JG CHAMPION OFF AT AVONFORD SCHOOL. MY

	D T	ransport repartment: ransport rovince of KwaZulu-Natal		GAZETTE LGKZNG12-2018-JUL REGION: ALL		
1)	Application Nu	mber: APP0100365	2)	Gazette Number: LGKZNG12-2018-JUL		
3)	Applicant: BAID NO. 1946/02 Association: No.		4)	Applicant Address: PO BOX1606 DURBAN 4000		
5)	Existing Licence ID NO. NOT AP	:e Holder: NOT APPLICABLE PLICABLE	6)	Existing Licence Holder Address: NOT APPLICABLE		
7)	Type of applica	tion: NEW OPERATING LICENCE	8)	Operating Licence Number: NOTAVAILABLE		
9)	Vehicle Type: C	DTHER	10)	1 X 0 (SEATED)		
11)	11) Region: DURBAN CENTRAL					
12.'	CHARTER SERVICE AND THEIR PERSONAL EFFECTS FROM KING SHAKA INTERNATIONAL AIRPORT TO PRE-ARRANGED COLLECTION POINTS WITHIN THE PROVINCE OF KWA-ZULU NATAL.					

		transport Department: Transport Province of KwaZulu-Natal		GAZETTE LGKZNG12-2018-JUL REGION: ALL
1)	Application N	lumber: APP0100368	2)	Gazette Number: LGKZNG12-2018-JUL
3)	ID NO. 77102	HMKHWANAZI 05543082 ISIPINGO-DURBAN TAXI ASSOCIATION	4)	Applicant Address: N 585 UMLAZI P.O. UMLAZI KWAZULU-NATAL KWA-ZULU NATAL 4031
5)	Existing Lice ID NO. NOT A	nce Holder: NOT APPLICABLE APPLICABLE	6)	Existing Licence Holder Address: NOT APPLICABLE
7)	Type of appli	cation: NEW OPERATING LICENCE	8)	Operating Licence Number: LGKZN1103000467
9)	Vehicle Type	: MINIBUS	10)	1 X 15 (SEATED) + 0 (STANDING)
11)	Region: NINC	GIZMU 1		
12.1	FROM ISII LEFT INTO PROSPEC SYDNEY F PROCEEC INTO ALIV MARKET F MARKET F PROSPEC	D THOMAS LANE. RIGHT INTO CHURCH LA CTION ROAD (R102). LEFT INTO N2, LEFT II ROAD, INTO WARWICK AVENUE, RIGHT W D ALONG WEST STREET, LEFT INTO FIELD VAL STREET, LEFT INTO ORDINANCE ROA ROAD: RANK 49- OFFLOAD.1.1. RETURN R ROAD PROCEED ON MARKET ROAD, PRO	NE, LI NTO M EST S STRE D, STR OUTE CEED	I4, LEFT INTO MOORE ROAD, RIGHT INTO TREET TO THEATRE LANE TAXI RANK (Z) OR ET, RIGHT INTO COMMERCIAL ROAD. LEFT RAIGHT INTO LEOPOLD STREET, PROCEED TO DURBAN TO ISIPINGO FROM RANK 49 ON
	TAXI RAN LEFT INTO AROUND AVENUE, ROUTE 1 RETURN STREET, I	K ON PROSPECTON ROAD OUTSIDE TOYO D JOYNER ROAD, LEFT INTO THE EAST AN AT SAPREF REFINERY GATES, AND PROC RIGHT INTO PROSPECTON ROAD, RIGHT AND RETURN ALONG THE SAME ROUTE 1 ROUTE DURBAN TO ISIPINGO: FROM TAX	OTA M /ENUE CEED (INTO TO ISIF I RANI POLD	PINGO TAXI RANK1.3.

		transport Department: Transport Province of KwaZulu-Natal		GAZETTE LGKZNG12-2018-JUL REGION: ALL
1)	Applicatio	n Number: APP0100442	2)	Gazette Number: LGKZNG12-2018-JUL
3)		E ZUNGU 04050285081 on: NOT AVAILABLE	4)	Applicant Address: PO BOX 1723 EMONDLO 3105
5)		icence Holder: NOT APPLICABLE T APPLICABLE	6)	Existing Licence Holder Address: NOT APPLICABLE
7)	Type of ap	plication: NEW OPERATING LICENCE	8)	Operating Licence Number: NOTAVAILABLE
9)	Vehicle Ty	pe: OTHER	10)	1 X 8 (SEATED) + 0 (STANDING)
11)	Region: U	THUKELA		
12.1	DRIVE THE LE	STRAIGHT TURN ON GOBINSIMBI STREI	ET AND DR CEED WITH	IN TO THE RIGHT AND PICK UP CHILDREN, I IVE STRAIGHT PASS CHURCH AND TURN TO I THEM TO DROPPED OFF AT NHLIZIYONHLE CK AND DROP THEM OFF ON THEIR HOMES.
12.2	AREA A	AND PICK UP CHILDREN TO THEIR DEST	INATIONS	NTER TO KAY-KAY ROAD AT EMADRESINI AND PROCEED WITH THEM TO DROPPED D AFTER NOON PICKED THEM, UP BACK AND

			transport Department: Transport Province of KwaZulu-Natal				GAZETTE LGKZNG12-2018-JUL REGION: ALL
1)	Ар	plication N	umber: APP0100736		2)	Gazette Number: LG	KZNG12-2018-JUL
3)	ID I	NO. 52122	BUTHELEZI 15668084 M.N.R (UMLAZI WEST) TAXI ASS		4)	Applicant Address: D 1585 UMLAZI TOW UMLAZI KWAZULU-NATAL KWA-ZULU NATAL 4031	NSHIP
5)			n ce Holder: NOT APPLICABLE PPLICABLE		6)	Existing Licence Hole NOT APPLICABLE	der Address:
7)	Тур	be of appli	cation: NEW OPERATING LICEN	ICE	8)	Operating Licence No. LGKZN1203000785	umber:
9)	Vel	nicle Type	MINIBUS		10)	1 X 15 (SEATED) + 0	(STANDING)
11)	Reg	gion: NING	IZMU 2				
12.1		CORNER	OF NGQWELE ROAD AND UKHO	OZI ROAD U	MLAZ	I STATION? DURBAN	(ALTERNATIVE).
		ROAD LEF ROAD NO HIGHWAY RIGHT INT TAXI RANI	E CORNER OF NGWELE ROAD T INTO MANGOSUTHU HIGHWA 1204 AND PROCEED TO EZIND INTO M4 INTO WEST STREET F O SHEPTONE STREET, LEFT IN K, LOAD AND RETURN IN REVER	AY RIGHTR I ONGENI OF RIGHT INTO NTO PINE ST RSE.	INTO F LOA TO P REE	ROAD 1403, INTO ROA AD AND LOAD LEFT IN OINT ROAD, RIGHT IN T TO PINE STREET OF	AD 1203, RIGHT INTO ITO MANGOSUTHU ITO BAY TERRACE, R UNIVERSITY AVENUE
12.2		CORNER	OF NGQWELE ROAD AND UKHC	DZI ROAD UI	MLAZ	I STATION - DALTON I	ROAD TAXI RANK.
		ROAD LEF 1403, LEF EZINDONO FREEWAY DRIVE, IN TO DALTO	E CORNER OF NGWELE ROAD IT INTO MANGOSUTHU HIGHWA I INTO PHILA NDWANDWE ROA GENI OFF LOAD AND LOAD, LEF I) LEFT INTO EDWIN SWALES OF IO UMBILO ROAD, GALE STREE IN TAXI RANK ALTERNATIVELY INE ROAD INTO WILLAMS ROAD	AY, RIGHT IN D, LEFT INT TT INTO MAN FF RAMP, IN ET, MOORE SOUTH CO/	NOT F O MA NGOS NTO S ROAE AST F	ROAD 1204, LEFT INTO INGOSUTHU HIGHWA SUTHU HIGHWAY INTO SOUTH COAST ROAD D, RIGHT INTO SYNEY ROAD, WISLEY ROAD,	O ROAD 1203, INTO ROAD Y AND PROCEED TO O M4(SOUTHERN INTO EDWIN SWALES VC ROAD/WILLIAMS ROAD MAYDON ROAD, LEFT
12.3		CORNER	OF NGQWELE ROAD AND UKHO	OZI ROAD U	MLAZ	I STATION - CLAIRWO	DOD.
		INTO ROA PROCEED RETURN ROAD NO LOAD ANI	E CORNER OF NGWELE ROAD A D 1103, RIGHT INTO SIMELANE TO UMLAZI CC. ALONG SOUTH SPINAL ROAD, L 1103, LEFT INTO ROAD NO 1103 D LOAD. INTO MANGOSUTHU HI	ROAD INTC LEFT INTO N 3, LEFT INTO GHWAY, LE) MUGA /IUGA O RO/ FT IN	GABE ROAD, RIGHT IN BE ROAD INTO SIMEL AD 1204 AND PROCES TO OLD SOUTH COAS	ITO SOUTH SPINAL ROAD ANE ROAD, RIGHT INTO ED TO EZINDONGENI OFF ST ROAD, LEFT INTO
			JRY ROAD, RIGHT INTO LEICHE NCLAIR ROAD, RIGHT INTO WC				
12.4		.CORNER	OF NGQWELE ROAD AND UKHO	OZI ROAD U	MLAZ	I STATION - BLUFF.	
		LEFT INTO INTO SOL M4(SOUTH LEFT INTO ROAD, LE COAST RO TO THE S	E CORNER OF NGWELE ROAD A MANGOSUTHU HIGHWAY,LEF DMON MAHLANGU ROAD, LEFT HERN FREEWAY), HIMALAYS OF TARA ROAD, INTO GRAY'S INN T INTO LIGHT HOUSE ROAD, L DAD, LEFT INTO SOUTH COAST FARING POINT AS PER FORWAF ERS ALONG THE ROUTE OTHE	T INTO ROA INTO MANO FF RAMP IN N ROAD AND EFT INTO B ROAD RIGH RD ROUTE I	D NO Gosu To Se Pro Luff It In N Re) 403 RIGHT INTO VEŃ ITHU HIGHWAY, MAN(ERVICES ROAD RIGH OCEED RIGHT INTO T/ ROAD (M16), AND PR FO MANGOSUTHU HIC VERSE.CONDITION: N	II YENI ROAD, RIGHT GOSUTHU HIGHWAY F INTO DURANTA ROAD, ARA ROAD INTO WESLEY COCEED TO SOUTH GHWAY AND PROCEED IO PICKING UP OF

		transport Department: Transport Province of KwaZulu-Natal		GAZETTE LGKZNG12-2018-JUL REGION: ALL
12.5	. CORNE		UKHOZI ROAD UMLAZI STATION – JACO	BS.
	ROAD LE MANGOS (EZINDON HIMALAY, INTO LER COAST R 11.B. JAC	FT INTO ROAD NO 804, INTC UTHU HIGHWAY AND PROC NGENI) OFFLOAD AND LOAD AS ROAD OFF RAMP, RIGHT WICK ROAD, LEFT INTO CH OAD AND RETURN ALONG T	THU HIGHWAY, SOUTH COASTS ROAD, F	RÓAD, LEFT INTO D MANGOSUTHU HIGHWAY UTHERN FREEWAY), SDOWNE ROAD, RIGHT DAD, LEFT INTO SOUTH
12.6	CORNER	OF NGQWELE ROAD AND U	JKHOZI ROAD UMLAZI STATION – PINETO	OWN.
	LEFT INT HIGHWAY FREEWAY MAIN RO	O MAGOSUTHU HIGHWAY A ((EZINDONGENI) OFF LOAD Y), M13, LEFT INTO EDEN RO AD, RIGHT INTO ESCOM RO/ TO HILL STREET AND PROC	OAD AND UKHOZI ROAD (UMLAZI STATIO ND PROCEED TO CORNER OF ROAD 120 AND LOAD, MANGOSUTHU HIGHWAY, N2 OAD OFF RAMP, RIGHT INTO STAPLETON AD, LEFT INTO SHEPSTONE ROAD, RIGH EED TO TAXI RANK AND RETURN ALONG	02 AND MANGOSUTHU 2 FREEWAY, N3 (WESTERN N ROAD, LEFT INTO OLD IT INTO CROMPTON ROAD,
12.7	. CORNER	R OF NGQWELE ROAD AND	UKHOZI ROAD UMLAZI STATION, SPRING	GFIELD PARK.
	ROAD, RI INTO ROA AND LOA (M21) TO DESIGNA LAKE TO LEFT ON CONDITIO	GHT INTO MANGOSUTHU HI AD 1103, RIGHT INTO MANGO D PROCEED FROM MANGOS SPRINGFIELD INDUSTERIAL TED TAXI STOPS AND TURN INANDA ROAD (M21) AT ROO TO N2 AND RETURN TO UML DNS: NO PASSENGER MAY E	AD AND UKHOZI ROAD (UMLAZI STATION IGHWAY, LEFT INTO JOSIAH DLAMINI RO OSUTHU HIGHWAY AND PROCEED TO EZ SUTHU HIGHWAY INTO ANS ALONG N2, F AREA, DROPPING OFF PASSENGERS A LEFT INTO SEACOW LAKE ROAD AND I CHDALE PARK INTERSECTION TURN RIG AZI ALONG THE SAME ROUTE IN REVER BE PICKED UP AT SPRINGFIELD PARK OF IAN THOSE DESTINED FOR UMLAZI.	AD, INTO ROAD 1102, LEFT ZINDONGENI, OFFLOAD RIGHT INTO INANDA ROAD ND PICKING UP AT RETURN ALONG SEACOW GHT INTO INANDA ROAD, RSE.
12.8	.CORNER	OF NGQWELE ROAD AND L	JKHOZI ROAD UMLAZI STATION - ALTERI	NATIVE PINETOWN.
	INTO MAN INTO ROA SINQAND MPEVU R AND PRO LEFT EDE CROMPT	NGOSUTHU HIGHWAY, LEFT AD 108075 AND RETURN, LEI AU ROAD AND RETURN ALON COAD, RIGHT INTO ROAD 100 ACEED TO EZINDONGENI, OF EN ROAD OFF RAMP, RIGHT	ND UKHOZI ROAD (UMLAZI STATION) AL FINTO JASIAH DLAMINI ROAD, RIGHT IN FT INTO MPEVU ROAD, LEFT INTO SOQA NG ISINQANDU ROAD INTO SOQALABA A 02, LEFT INTO ROAD 1103, RIGHT INTO N FLOAD AND LOAD, N2 FREEWAY, N3(WE INTO STAPLETON ROAD, LEFT INTO OLI LL STREET AND PROCEED TO THE TAXI SE.	TO MPEVU ROAD , LEFT LABA AVENUE INTO VENUE, RIGHT INTO IANGOSUTHU HIGHWAY ESTERN FREEWAY), M13, D MAIN ROAD, LEFT INTO
12.9	CORNER	OF NGQWELE ROAD AND U	JKHOZI ROAD UMLAZI STATION - WESTM	IEAD(PINETOWN).
	INTO ROA FREEWAY RIGHT IN GILLITS F RIGHT IN	AD 1103, LEFT INTO ROAD 1(Y, N3 (WESTERN FREEWAY) TO ALBERT ROAD, LEFT INT ROAD, LEFT INTO RICHMONI	AD AND UKHOZI ROAD (UMLAZI STATION 024 AND PROCEED TO EZINDONGENI OF , RIGHT INTO RICHMOND ROAD, LEFT IN O ALEXANDRA ROAD, LEFT INTO TRAFF D ROAD, INTO OLD MAIN ROAD, RIGHT IN EED TO TAXI RANK AND PROCEED TO T SE	FLOAD AND LOAD. N2 ITO WESTMEAD ROAD, ORD ROAD, RIGHT INTO ITO CROMPTON STREET,
12.10	CORNER	OF NGQWELE ROAD AND U	KHOZI ROAD UMLAZI STATION - EMAWE	LENI.
	LEFT INT HIGHWAY	O ROAD 804 INTO ZIHLAHLA Y AND PROCEED TO CORNE	AND UKHOZI ROAD (UMLAZI STATION) A ROAD RIGHT INTO UKHOZI ROAD LEFT R OF ROAD 1202 AND MANGOSUTHU HI O ROAD NO 2003 AND PROCEED TO EM UTES BELOW.	INTO MANGOSUTHU GHWAY (EZINDONGENI)

		transport		GAZETTE
SA		Department:		LGKZNG12-2018-JUL
		Transport Province of KwaZulu-Natal		REGION: ALL
	annis ann	Fromince of Kwazulu-Matar		
12.11	CORNER	OF NGQWELE ROAD AND UK	HOZI ROAD UMLAZI STATION - EMSHIY	ENI HOSPITAL.
	TURN LEI MANGOS TO MSHIN	FT INTO MANGOSUTHU HIGH\ UTHU HIGHWAY (EZINDONGE	D AND UKHOZI ROAD (UMLAZI STATION WAY AND PROCEED TO CORNER OF RO NI) OFF LOAD AND LOADTURN LEFT IN F AND PICKING UP PASSENGERS AND BELOW.	ÓAD NO 1202 AND TO THE ROAD LEADING
12.12	CORNER	OF NGQWELE ROAD AND UK	HOZI ROAD UMLAZI STATION - EZIMBU	IZINI.
	RIGHT IN INTO ROA AND LOA REUNION	TO MANGOSUTHU HIGHWAY AD NO 1103 RIGHT INTO MANO D TURN RIGHT INTO VENI YEN	D AND UKHOZI ROAD (UMLAZI STATION LEFT INTO JOSAIH DLAMINI ROAD, INTO GOSUTHU HIGHWAY AND PROCEED TO NI ROAD INTO ROAD NO 12 INTO OLD S SENGERS AND RETURN ALONG OLD SU UZINI TAXI RANK.	Ó ROAD NO 1102 LEFT EZINDONGENI OFF LOAD OUTH COAST ROAD TO
12.13	CORNER RANK).	OF NGQWELE ROAD AND UK	HOZI ROAD UMLAZI STATION - DURBA	N (PINE STREET TAXI
	RIGHT IN LEFT INT SIQANDU RIGHT IN PROCEEI	TO MANGOSUTHU HIGHWAY O ROAD NO 108075 AND RETU ROAD AND RETURN ALONG TO ROAD NO 1002 LEFT INTO	D AND UKHOZI ROAD (UMLAZI STATION LEFT INTO JOSIAH DLAMINI ROAD RIGH JRN LEFT TO MPEVU ROAD LEFT INTO SINQANDU INTO SOQALABA AVENUE R ROAD 1103 RIGHT INTO MANGOSUTHU O AND LOAD TURN INTO THE M4 RIGHT	ÍT INTO MPEVU ROAD SOQALABA AVENUE INTO RIGHT INTO MPEVU ROAD J HIGHWAY AND
12.14	CORNER TAXI RAN		HOZI ROAD UMLAZI STATION - DURBA	N (UNIVERSITY AVENUE
	ROAD LE	FT INTO ROAD NO 1204 AND F O MOORE ROAD WARWICK AV	D AND UKHOZI ROAD (UMLAZI STATIOI PROCEED TO EZINDONGENI OFFLOAD /ENUE, ALICE STREET RIGHT INTO GR ET, SERVICE ROAD, UNIVERSITY AVENI	AND LOAD TURN INTO M4
12.15	CORNER	OF NGQWELE ROAD AND UK	HOZI ROAD UMLAZI STATION - SOUTH	COAST ROAD.
	ROAD INT MAPHUTH MAPHUTH ROAD NC MANGOS	FO ROAD 1103,RIGHT INTO MA HA ROAD AND RETURN ALON HA ROAD AND RETURN ALON 103, LEFT INTO ROAD NO 12 UTHU HIGHWAY, OLD SOUTH URN ALONG SOUTH COAST R	D AND UKHOZI ROAD (UMLAZI STATIOI ABHUDA ROAD, LEFT INTO MQANGALA G MAPHUTHA ROAD, LEFT INTO MQANG G NAPHUTHA ROAD, RIGHT INTO MABH 204 AND PROCEED TO EZINDONGENI C COAST ROAD, SOUTH COAST ROAD, F OAD, RIGHT INTO MANGOSUTHU HIGH	ROAD, RIGHT INTO GALA ROAD, RIGHT INTO IUDA ROAD, RIGHT INTO OFFLOAD AND LOAD INTO RIGHT INTO SIRDAR ROAD
		TION: NO PICKING UP OF PAS BURY ROAD UNTIL REACHING	SENGERS WITHIN THE MONTCLAIR AR SOUTH COAST ROAD.	EA FROM ENTERING

		transport Department: Transport Province of KwaZu	lu-Natal			GAZETTE LGKZNG12-2018-JUL REGION: ALL
1)	Application I	Number: APP010079	0	2)	Gazette Number: LG	KZNG12-2018-JUL
3)	ID NO. 49112		TAXI ASSOCIATION	4)	Applicant Address: 19 STEEPLE ROAD KENVILLE DURBAN 4051	
5)	Existing Lice ID NO. NOT A	n ce Holder: NOT AF APPLICABLE	PPLICABLE	6)	Existing Licence Ho NOT APPLICABLE	lder Address:
7)	Type of appl	cation: NEW OPER	ATING LICENCE	8)	Operating Licence N	umber: NOTAVAILABLE
9)	Vehicle Type	: MINIBUS		10)	1 X 15 (SEATED) + 0	(STANDING)
11)	Region: GRE	ATER NORTH				
12.1	TO ALL TI INANDA F UMGENI I BEREA R ALICE ST	HE ROUTES WITHIN ROAD (M21)AND ALC ROAD, RIGHT INTO DAD NORTH INTO C REET OR ALONG AI	I THE NEWLANDS W ONG ANY OF THE FO ALPINE ROAD INTO OLD DUTCH ROAD IN LICE STREET RIGHT	/EST ARE/ DLLOWING BRICKFIE NTO ALICE INTO SO	A INTO NEWLANDS V 3 ROUTES: I. RIGHT I 2LD ROAD LEFT INTO	
						AND BRICKFIELD ROAD) AND BRICKFIELD ROAD).
	ROAD, RI STREET, PROCEEI	GHT INTO NORTH C RIGHT INTO FIELD S ALONG FIELD STF	COAST ROAD, INTO STREET, AND PROC	UMGENI F CEED TO T JEEN STR		Y, RIGHT INTO PINE
	SETTING	DOWN ON RETURN	LEG ALONG UMGE	NI ROAD)	•	E RESTRICTED FROM

ON THE RETURN TRIP TO NEWLANDS WEST, NO PASSENGERS MAY BE SET DOWN UNTIL REACHING NEWLANDS WEST DRIVE OR BRIARDALE DRIVE.

		transport Department: Transport Province of KwaZulu-Natal		GAZETTE LGKZNG12-2018-JUL REGION: ALL
12.2	_	TO NEWLANDS.		
	CANONG ROAD, LE	ATE ROAD, INTO THE N3, INTO	HT INTO SOLDIERS WAY, RIGHT INTO THE N2,LEFT INTO THE M19 OFF RAN RIVE OR BRIARDALE DRIVE AND CON DS/WESTRIDGE.	1P, LEFT INTO INANDA
	ALTERNA	TIVE		
	CANONG LEFT INT	ATE ROAD, INTO THE N3INTO	, ALONG FIELD STREET, LEFT INTO L THE N2LEFT INTO THE M19 OFF RAMI BRIARDALE DRIVE AND CONTINUE A IDS/WESTRIDGE.	P LEFT INTO INANDA ROAD,
	ALTERNA	TIVELY.		
	CANONG	ATE ROAD, INTO N3, INTO N2, O NEWLANDS WEST DRIVE.	T, ALONG FIELD STREET LEFT INTO LEFT INTO THE M19 OFF – RAMP, LEF	
		LE DRIVE AND CONTINUE ALO ESTRIDGE.	NG ANY OF THE NEWLANDS WEST R	OUTES TO NEWLANDS
	ALTERNA	TIVELY		
			ET, ALONG FIELD STREET INTO ALBE UMGENI ROAD (M19), RIGHT INTO TH	
	INTO NOI IN (1.3).	RTH COAST ROAD, RIGHT INTO) SEA COW LAKE ROAD, INTO INANDA	A ROAD AND PROCEED AS
12.3	REHABIL DRIVE, R	ITATION CENTRE(KHULULA HO IGHT INTO INANDA ROAD, RIGI	AREA /MILARINA DRIVE, VIA NEWLAN DUSING PROJECT),INTO BRIARDALE D HT INTO THE N2,INTO N3,INTO BEREA D PROCEED TO RANK NO.69 ON ALICE	RIVE, ALONG BRIARDALE ROAD NORTH, INTO OLD
12.4	BRIARDA N3 INTO	LE DRIVE, RIGHT INTO INANDA	LEHILL DRIVE, LEFT INTO HILLDALE [NROAD, RIGHT INTO THE N2,ALONG I CH ROAD, INTO ALICE STREET, AND I	NTO THE N3,ALONG THE
12.5	NEWLAN	DS WEST TO PINETOWN		
	PASSENC LEFT TO INANDA F	GERS, RIGHT TO 1022507 PICK 1022507 PICK UP PASSENGER ROAD, INTO M19, LEFT TO BEV	NEWLANDS WEST, DRIVE LEFT TO C, UP PASSENGERS, LEFT TO 108296 P S, INTO BRIARDALE DRIVE PICK UP P ISS ROAD, RIGHT TO JOSIAH GUMED RETURN ON THE SAME ROUTE	ICK UP PASSENGERS, ASSENGERS, RIGHT TO
12.6	NEWLAN	DS WEST TO UMHLANGA ROC	<s< td=""><td></td></s<>	
	PASSENC PICK UP RAMP TC BOULEVA	GERS, RIGHT TO 1022507 PICK PASSENGERS, RIGHT TO INAN) GATEWAY MALL SET DOWN F	NEWLANDS WEST DRIVE LEFT TO CA UP PASSENGERS, LEFT TO 108296 LI DA ROAD, INTO N2 OFF-RAMP AND T ASSENGERS BACK TO THE MAIN RO GOON DRIVE, INTO TANAGER WAY T	EFT TO BRIARDALE DRIVE URN RIGHT TO M41 OFF- AD INTO PALM
12.7	NEWLAN	DS WEST TO BESTER		
	PASSENC PICK UP AND TUR	GERS, RIGHT TO 1022507 PICK PASSENGERS, RIGHT TO INAN	NEWLANDS WEST DRIVE TO CASTLE UP PASSENGERS, LEFT TO 108296 LI ADA ROAD TO M25 (CURNICK NDLOV EVARD, RIGHT TO TOLQOLA ROAD, L TE.	EFT TO BRIARDALE DRIVE U HIGHWAY), OFF-RAMP



Department: Transport **Province of KwaZulu-Natal** GAZETTE LGKZNG12-2018-JUL REGION: ALL

12.8 NEWLANDS WEST TO KWA MASHU

FROM NEWLANDS WEST TAXI RANK IN NEWLANDS WEST DRIVE LEFT TO CASTLE HILL DRIVE PICK UP PASSENGERS, RIGHT TO 1022507 PICK UP PASSENGERS, LEFT TO 108296 LEFT TO BRIARDALE DRIVE, LEFT TO INANDA ROAD, INTO MALANDELA ROAD, RIGHT TO KWA MASHU TAXI RANK AND RETURN THE SAME ROUTE.

	1000			
		transport		GAZETTE
2		Department: Transport		LGKZNG12-2018-JUL
	AND SUIT	Province of KwaZulu-Natal		REGION: ALL
1)	Application I	Number: APP0100808	2)	Gazette Number: LGKZNG12-2018-JUL
3)	Applicant: B ID NO. 72112 Association:		4)	Applicant Address: 11 VILLAGE NEWS 20 ELAND AVENUE AMANZIMTOTI 4126
5)	Existing Lice ID NO. 83070	ence Holder: NM MKHIZE 060627081	6)	Existing Licence Holder Address: P O BOX 3546 DURBAN KWA-ZULU NATAL 4000
7)	Type of appl	ication: NORMAL TRANSFER	8)	Operating Licence Number: LGKZN1303001066
9)	Vehicle Type		10)	1 X 15 (SEATED) + 0 (STANDING)
11) 12.1		RBAN CENTRAL ANK NO.70 (DUNBAR ROAD) CATO MANOR		
	LEFT INT ROAD, RI PROCEEI CANONG CATO MA OFF-RAM LEFT INT ROAD AN VICTORIA STREET, OFF-RAM LEFT INT ROAD AN	O AN OFF-RAMP TO BEREA ROAD NORTH, GHT INTO MARKET ROAD, RIGHT INTO LEG D TO THE END POINT AT CANONGATE SOU ATE ROAD SOUTH TAXI RANK (DURBAN) T NOR. INTO CANONGATE ROAD, INTO WES IP TO BRICKFIELD ROAD, LEFT INTO BRICK O BELLAIR ROAD, RIGHT INTO WIGGINS R ID PROCEED TO RANK NO:70 ON DUNBAR P TO STARTING POINT: RANK NO:70 (DUN A STREET, RIGHT INTO QUEEN STREET, RI INTO CANONGATE ROAD, INTO THE WEST IP TO BRICKFIELD ROAD, LEFT INTO BRICK ID PROCEED TO RANK NO:70 ON DUNBAR IP TO BRICKFIELD ROAD, LEFT INTO BRICK ID BELLAIR ROAD, RIGHT INTO WIGGINS R ID PROCEED TO RANK NO:70 ON DUNBAR	ALON OPOLI JTH T O STA STERN KFIELI OAD, I ROAE BAR F GHT I FERN KFIELI OAD, I ROAE	AXI RANK. RETURN JOURNEY - FROM ARTING POINT: RANK NO:70 (DURBAR ROAD) I FREEWAY (N3), WESTBOUND, LEFT INTO AN D ROAD, RIGHT INTO JAN SMUTS HIGHWAY, LEFT INTO DUNBAR ROAD, ALONG DUNBAR D.RETURN JOURNEY - FROM VICTORIA STREET ROAD) CATO MANOR.FROM PICK UP POINT ON NTO RUSSEL STREET, LEFT INTO LEOPOLD FREEWAY (N3) WESTBOUND, LEFT INTO AN D ROAD, RIGHT INTO JAN SMUTS HIGHWAY, LEFT INTO DUNBAR ROAD, ALONG DUNBAR D.
12.2	TAXI STO FROM RA BELLAIR ROAD, LE INTO AN ROAD SC STREET F SOLDIER ALTERNA FROM RA FRANCOI GALE STF LEFT INTO WEST ST	IP) INK NO.70 ON DURBAR ROAD, ALONG DUN ROAD, RIGHT INTO JAN SMUTS HIGHWAY, IFT INTO AN ONRAMP TO THE WESTERN F OFF-RAMP T BEREA ROAD NORTH, RIGHT DUTH, INTO BEREA ROAD, INTO WEST STR RIGHT INTO VICTORIA STREET TO THE EN S 'WAY BUS RANK. ITIVE - ROUTE INK NO.70 ON DUNBAR ROAD ALONG DUN S ROAD, LEFT INTO UMBILO ROAD [RIGHT REET, RIGHT INTO MOORE ROAD, LEFT IN O CANONGATE ROAD AND PROCEED TO C	IBAR I LEFT REEV INTO EET L D OF BAR F INTO TO W/ CANOI	ROAD, LEFT INTO BOOTH ROAD INTO BEREA ROAD INTO WEST STREET OR INTO ARWICK AVENUE {ALONG WARWICK AVENUE, NGATE SOUTH TAXI RANK} OR {RIGHT INTO QUEEN STREET, RIGHT INTO VICTORIA STREET
	RESTRIC	TED FROM PICKING UP ALONG BEREA RO	AD SC	OUTH AND WEST STREET





Department:

GAZETTE

LGKZNG12-2018-JUL

REGION: ALL

Transport Province of KwaZulu-Natal

PROCEED TO RANK NO: 70 ON DUNBAR ROAD.

12.4 FROM RANK NO.70 DUNBAR ROAD, ALONG DUNBAR ROAD, CROSS OVER BOOTH ROAD, INTO RIDGE VIEW ROAD, LEFT INTO SUNDERLAND ROAD, LEFT INTO UMKUBAAN DRIVE, RETURN ALONG UMKUBAAN DRIVE, RIGHT INTO RIDGE VIEW ROAD, RIGHT INTO BOOTH ROAD, LEFT INTO BELLAIR ROAD, AND PROCEED ALONG BELLAIR ROAD TO THE RANK ON BELLAIR ROAD, AND PROCEED ALONG BELLAIR ROAD. RIGHT INTO JAN SMUTS HIGHWAY. LEFT INTO BRICKFIELD ROAD. LEFT INTO RANDLES ROAD, LEFT INTO AN ON-RAMP TO THE WESTERN FREEWAY (N3), EASTBOUND, ALONG THE N3, LEFT INTO AN OFF-RAMP TO BEREA ROAD NORTH INTO OLD DUTCH ROAD, RIGHT INTO MARKET STREET, RIGHT INTO LEOPOLD STREET, INTO CANONGATE SOUTH TAXI RANK. ALTERNATIVE RIGHT INTO BOTANIC GARDENS ROAD. LEFT INTO BEREA ROAD SOUTH. INTO BEREA ROAD. INTO WEST STREET, LEFT INTO FIELD STREET, LEFT INTO QUEEN STREET, RIGHT INTO VICTORIA STREET TO THE END POINT ON VICTORIA STREET OPPOSITE SOLDIERS WAY BUS RANK AND RETURN AS PER 4.2 OR 4.4 RETURN FROM VICTORIA STREET TAXI STOP TO STARTING POINT: RANK NO: 70 (DUNBAR ROAD) CATO MANORS FROM PICK UP POINT ON VICTORIA STREET, RIGHT INTO QUEEN STREET, RIGHT INTO RUSSEL STREET, LEFT INTO LEOPOLD STREET, INTO CANONGATE ROAD INTO THE WESTERN FREEWAY (N3), WESTBOUND, LEFT INTO AN OFF-RAMP TO BRICKFIELD ROAD, LEFT INTO BRICKFIELD, RIGHT INTO JAN SMUTS HIGHWAY, LEFT INTO BELLAIR ROAD, RIGHT INTO WIGGINS ROAD, LEFT INTO DUNBAR ROAD, ALONG DUNBAR ROAD AND PROCEED TO RANK NO: 70 DUNBAR. INTO GALE STREET, RIGHT INTO MOORE ROAD, LEFT INTO WARWICK AVENUE, JALONG WARWICK AVENUE, LEFT INTO CANONGATE ROAD AND PROCEED TO CANONGATE SOUTH TAXI RANKI AND **RETURN AS PER 4.2** FROM CANONGATE SOUTH TAXI RANK, INTO CANONGATE ROAD, INTO WESTERN FREEWAY N3, WESTBOUND, LEFT INTO CANONGATE ROAD, INTO AN OFF-RAMP TO BRICKFIELD ROAD, RIGHT INTO JAN SMUTS HIGHWAY, LEFT INTO BELLAIR ROAD PROCEED LEFT INTO BOOTH ROAD, LEFT INTO RIDGE VIEW ROAD, LEFT INTO SUNDERLAND ROAD, LEFT INTO UMKUBAAN DRIVE, RETURN ALONG UMKUBAAN DRIVE, RIGHT INTO RIDGE VIEW ROAD, ACROSS BOOTH ROAD INTO DUNBAR ROAD AND

			Dej Tra	ans partm nspor vince	ent: t			latal												I		ZN	G12	2-20 ⁻	ТЕ 18-JI	-	
1)	Applica	ion	Num	ber: A	PP0	1008	15						2)	(Gaz	ette	Nu	nbe	er: L	GK	ZNC	G12-	-20	18-J	UL		
3)	Applica ID NO. 6 Associa ASSOC	211(tion:	04584 : CA1	1084		TAX	IOW	/NEF	RS				4)	3 E H	3567 3RI/	lica 7 KF AND AZU I	IS⊦ EN	NA	RO								
5)	Existing ID NO. I					ΟΤ Α	PPLI	CAB	LE				6)			T AP				lold	ler A	\dd	res	s:			
7)	Type of	appl	licati	on: N	EW C	OPER		NG L	ICEN	ICE			8)	(Эре	rati	ng L	.ice	nce	Nu	mb	er: 1	135	3425	5		
9)	Vehicle	Гуре	e: MII	VIBUS	3								10)		1 X ⁻	15 (SEA	TE	D) +	0 (STA	ND	ING	i)			
11)	Region:	DUF	RBAN	CEN	TRAI	L																					
12.1	I CAT	CR	REST	TO D	URB.	AN.																					
	ROA ROA PRO FOLI) IN),RI),RI),RI) (CEE OW 30U	to M Ght Ght D TU S. ND: F	OM A OLVE INTO INTO RNIN	R R JAN MAR G LE	DAD, SMU RKET FT IN RWIC	LEF1 TS F ROA ITO \	Γ INT IIGH ΔD,R WAR	TO CA WAY IGHT WIC	ATO ((M (INT K A) OLD	MA 13),I O L /EN	NOF NTC EOF UE /	r,in ⁻) be Poli ' oli I rc	TÒ RE D S D D	OW A R TRE UT(EN OAE EET CH I	AVE D NC RIC ROA	ENU DRT HT D T	E,Íľ H,II INT AX	NTC NTC O V I RA) BII) OL VAF NK	DST DDD WIG ANI ANI	ON OUT CK D R	E CH AVE ETU	INUE JRN J	ANE AS	
	BER AVE	EA R	OAD	IARK SOU CAT AR R	TH,LI O MA	EFT Í	NTO R RO) Jan Ad,f	I SM RIGH	UTS IT IN	HIC TO	3HW MOL	AY VEF	(M1 R R	3) L OAI	.EF ⁻ D,LE	F IN	TO INT	BID O C	ST(RO	ONE MP	RC)AD	,INÌ	όο	WEN	

			transpo Department: Transport Province of K	waZulu-Natal				LGI	AZETTE KZNG12-2018-J GION: ALL	
1)	Ар	plication N	lumber: APP01	00816		2)	Gazette Nui	mber: LGKZN	G12-2018-JUL	
3)	ID As	plicant: N NO. 73050 sociation: SOCIATIO	55286088 INNERCITY CI	RCLE MINIBU	IS	4)	Applicant A 84 SOMTES 96 NORTHL NORTH BEA KWAZULU-I	SU ROAD YN ACH		
							4001			
5)			nce Holder: NC APPLICABLE	OT APPLICAB	LE	6)	Existing Lic	cence Holder A CABLE	Address:	
7)	Ту	pe of appli	cation: NEW O	PERATING LI	CENCE	8)	Operating L	icence Numb.	er: LKNKZN013	31914
9)	Vel	hicle Type	: MINIBUS			10)	1 X 13 (SEA	TED) + 0 (STA	ANDING)	
11)	Re	gion: DUR	BAN CENTRAL							
12.1	I		PROVED TAXI JRN. NO PICKI						F KWAZULU-NA	TAL
12.2	2		NK NO. 44B, S ROAD AT FISH							
		INTO SON	LICE STREET, I ITSEU ROAD, F D BRICKHILL RI EED TO RANK	RIGHT INTO E OAD, INTO P	BRICKHILL	ROAD/PLA D, INTO RA	AYFAIR ROAE ANK 44D ON F), RIGHT INTO POINT ROAD /	OLD FORT RO	DAD,
			NK 44A, SOUTH FISHER STREE							POINT
			RKET ROAD, LE FISHER STREE							
		OR								
		RIGHT IN ROAD, LE	RKET ROAD, LE TO SOMTSEU F FT INTO BRICK OR PROCEED T	ROAD, RIGHT (HILL ROAD,	INTO BRIG	CKHILL RC	AD/PLAYFAII	R ROAD, RIGH 4D ON POINT	HT INTO OLD F	ORT

		transport Department: Transport Province of KwaZulu-Natal	GAZETTE LGKZNG12-2018-JUL REGION: ALL
12.3	LEFT INTO	NK 44D IN POINT ROAD AT FISHER STREET TO RANKS O PINE STREET, RIGHT INTO RUSSELL STREET, LEFT I POLD STREET	
	OR		
		NONGATE ROAD, RIGHT INTO WARWICK AVENUE, INTO EFT INTO ALICE STREET, TO RANK 44B ON SOUTH EAS ROAD.	
	STREET,	OINT ROAD, INTO BRICKHILL ROAD, LEFT INTO SOMTS INTO PRINCE ALFRED STREET, RIGHT INTO ORDINANG A ON LEOPOLD STREET.	
	OR		
		OMTSUE ROAD LEFT INTO NMR AVENUE INTO WALNUT OPOLD STREET – TO RANK 44A ON LEOPOLD STREET N	
	OR		
	SYDENHA	D STREET, RIGHT INTO WARWICK AVENUE, INTO CENT AM ROAD BACK INTO CENTENARY ROAD, INTO MARKE B ON SOUTH EAST CORNER OF ALICE STREET AND MA	T ROAD, LEFT INTO ALICE STREET, TO
	ALONG POSTREET,	NNK 44C IN POINT ROAD AT SOUTHAMPTON STREET TO OINT ROAD, INTO SHEPSTONE STREET, RIGHT INTO B INTO GILLESPIE STREET, LEFT INTO WEST STREET - I FREET, RIGHT INTO WARWICK AVENUE.	ELL STREET, LEFT INTO PRINCE
	OR		
		TO POINT ROAD, INTO BRICKHILL ROAD, LEFT INTO SO INTO PRINCE ALFRED STREET.	DMTSEU ROAD, LEFT INTO - STANGER
	OR		
		ENUE INTO WALNUT ROAD – RIGHT INTO ORDINANCE F A ON LEOPOLD STREET NEAR BEREA STATION.	ROAD, INTO LEOPOLD STREET – TO
	OR		
	BACK INT	TO WARWICK AVENUE, INTO CENTENARY ROAD, TURI TO CENTENARY ROAD, INTO MARKET ROAD, LEFT INTO AST CORNER OF ALICE STREET AND MARKET ROAD.	
	OR		
	LEFT INTO	OINT ROAD, INTO SHEPSTONE STREET INTO MAZZEP O POINT ROAD, LEFT INTO PINE STREET, RIGHT INTO TO RANK 44A ON LEOPOLD STREET NEAR BEREA STA	RUSSELL STREET, LEFT INTO LEOPOLD
	OR		
	INTO CEN EAST COI	TO WARWICK AVENUE, INTO CENTENARY ROAD, "U"TU NTENARY ROAD, INTO MARKET ROAD, LEFT INTO ALIC RNER OF ALICE STREET AND MARKET ROAD. SENGERS TO BE PICKED UP/DROPPED OFF ALONG THI D	E STREET, TO RANK 44B ON SOUTH
12.4		NER CITY CIRCLE TAXI RANK TO POINT WITHIN THE PF	ROVINCE OF KZN ONLY. NO PICKING UP



transport Department: Transport Province of KwaZulu-Natal

GAZETTE LGKZNG12-2018-JUL

REGION: ALL

12.5 VULINDLELA TAXI RANK TO POINT WITHIN THE PROVINCE OF KZN ONLY. NO PICKING UP OR SETTING DWON OF PASSENGERS EN ROUTE.

		transport Department: Transport Province of KwaZulu-Natal		GAZETTE LGKZNG12-2018-JUL REGION: ALL
1)	Application	Number: APP0100824	2)	Gazette Number: LGKZNG12-2018-JUL
3)	Applicant: S ID NO. 47050 Association:		4)	Applicant Address: 29545 UMHLATHUZANA ROAD TSHELIMNYAMA KWAZULU NATAL 3601
5)	Existing Lice ID NO. NOT	ence Holder: NOT APPLICABLE APPLICABLE	6)	Existing Licence Holder Address: NOT APPLICABLE
7)	Type of appl	ication: NEW OPERATING LICENCE	8)	Operating Licence Number: NOTAVAILABLE
9)	Vehicle Type	: OTHER	10)	1 X 15 (SEATED) + 0 (STANDING)
11)	Region: DUF	RBAN CENTRAL		
12.1	ROUTES	TO BE TRAVELLED BY MY VEHICLE		
	PICK UP ROAD TC SHAYAM TO JOIN JOIN DUE MZAMBIA UP, I DRI MARIAN I 14H30. A DROP TH	AT HOUSE NO.29509, NO.213111 AND NO.5 PICK UP AT HOUSE NO.22610 X 3 AND NO OYA ROAD TO PICK UP AT HOUSE NO.467 NKAZIMULO ROAD TO PICK UP AT HOUSE BE ROAD TO PICK UP AT HOUSE NO.29910 ROAD TO PICK UP AT HOUSE NO.21745, N VE STRAIGHT TO JOIN MERCURY CRESCE RIDGE PRIMARY SCHOOL. I TURN LEFT AI	645. FI 0.2262 X 2. F NO.21 . FROM WHICH INT MA ND PA O THE	I IS MY LAST PICK UP. ONCE I FINISH MY PICK AIN ROAD THAT TAKES US STRAIGHT TO RK THE VEHICLE AT THE PARKING ZONE TILL IR HOMESTEAD USING THE SAME ROUTE AND

	transport Department: Transport Province of KwaZulu-Natal		GAZETTE LGKZNG12-2018-JUL REGION: ALL
1)	Application Number: APP0100766	2)	Gazette Number: LGKZNG12-2018-JUL
3)	Applicant: PK MCWANE ID NO. 6312065628086 Association: NOT AVAILABLE	4)	Applicant Address: 2 PETER ROAD AVOCA HILLS DURBAN KWA-ZULU NATAL 4051
5)	Existing Licence Holder: NOT APPLICABLE ID NO. NOT APPLICABLE	6)	Existing Licence Holder Address: NOT APPLICABLE
7)	Type of application: NEW OPERATING LICENCE	8)	Operating Licence Number: 1288169
9)	Vehicle Type: OTHER	10)	1 X 4 (SEATED) + 0 (STANDING)
11)	Region: DURBAN WEST		
12.1	from f976 ntuzuma ,ntuzuma township ,kwamashu return to f976 ntuzuma township ,kwa-mashu .	u to points w	ithin a radius of 50 (fifty) kilometers therefrom and

		transport Department: Transport		GAZETTE LGKZNG12-2018-JUL
	AUGULANA SUIT	Province of KwaZulu-Natal		REGION: ALL
1)	Application N	Number: APP0100794	2)	Gazette Number: LGKZNG12-2018-JUL
3)	Applicant: EE ID NO. 66071 Association:		4)	Applicant Address: Q1224 UMLAZI TOWNSHIP P.O. UMLAZI 4031
5)	Existing Lice ID NO. 42090	nce Holder: KG MIYA 75129083	6)	Existing Licence Holder Address: 2256 FAST TREK EAST CATO MANOR, MAYVILLE DURBAN KWA-ZULU NATAL 4091
7)	Type of appli	cation: NORMAL TRANSFER	8)	Operating Licence Number: LGKZN1303000228
9)	Vehicle Type	: MINIBUS	10)	1 X 13 (SEATED) + 0 (STANDING)
11)	Region: DUR	BAN CENTRAL		
12.1	FROM RA BELLAIR F ROAD, LE LEFT INTO ROAD, RIO PROCEEL CANONGA CATO MAI OFF-RAM LEFT INTO ROAD ANI TAXI STO VICTORIA STREET, I	NK NO.70 ON DUNBAR ROÁD, ALONG DI ROAD, RIGHT INTO JAN SMUTS HIGHWA FT INTO AN ON-RAMP TO THE WESTER D AN OFF-RAMP TO BEREA ROAD NORT GHT INTO MARKET ROAD, RIGHT INTO L D TO THE END POINT AT CANONGATE SI ATE ROAD SOUTH TAXI RANK (DURBAN) NOR. INTO CANONGATE ROAD, INTO WI P TO BRICKFIELD ROAD, LEFT INTO BRI D BELLAIR ROAD, RIGHT INTO WIGGINS D PROCEED TO RANK NO:70 ON DUNBA P TO STARTING POINT: RANK NO:70 (DU STREET, RIGHT INTO QUEEN STREET,	UNBAR Y, LEFT N FREE H, ALON EOPOL OUTH T, OUTH T, OTO STA ESTERN CKFIELI ROAD, I ROAD, I ROAE JNBAR F RIGHT I STERN	ARTING POINT: RANK NO:70 (DURBAR ROAD) I FREEWAY (N3), WESTBOUND, LEFT INTO AN D ROAD, RIGHT INTO JAN SMUTS HIGHWAY, LEFT INTO DUNBAR ROAD, ALONG DUNBAR D.RETURN JOURNEY - FROM VICTORIA STREET ROAD) CATO MANOR.FROM PICK UP POINT ON NTO RUSSEL STREET, LEFT INTO LEOPOLD FREEWAY (N3) WESTBOUND, LEFT INTO AN

OFF-RAMP TO BRICKFIELD ROAD, LEFT INTO BRICKFIELD ROAD, RIGHT INTO JAN SMUTS HIGHWAY, LEFT INTO BELLAIR ROAD, RIGHT INTO WIGGINS ROAD, LEFT INTO DUNBAR ROAD, ALONG DUNBAR ROAD AND PROCEED TO RANK NO:70 ON DUNBAR ROAD.



RETURN JOURNEY - FROM VICTORIA STREET TAXI STOP TO STARTING POINT: ENSIMB.

		transport Department: Transport Province of KwaZulu-Natal		GAZETTE LGKZNG12-2018-JUL REGION: ALL
1)	Application N	Number: APP0100841	2)	Gazette Number: LGKZNG12-2018-JUL
3)	ID NO. 77101	TDUMAKUDE 05424086 NOT AVAILABLE	4)	Applicant Address: GALUBASI AREA GREYTOWN KWA-ZULU NATAL 3257
5)	Existing Lice ID NO. NOT A	nce Holder: NOT APPLICABLE APPLICABLE	6)	Existing Licence Holder Address: NOT APPLICABLE
7)	Type of appli	cation: NEW OPERATING LICENCE	8)	Operating Licence Number: NOTAVAILABLE
9)	Vehicle Type	: OTHER	10)	1 X 15 (SEATED) + 0 (STANDING)
11)	Region: UMC	GUNGUNDLOVU		
12.1	SCHOLAF	267 DUMAKUDE SCHOOL PICK UP 4 SCH RS TURN BACK TO KWALEJE PICK UP 5 S RS GO BACK TO NZAMA STORE PICK UP	SCHOLA	

2.1 FROM D1267 DUMAKUDE SCHOOL PICK UP 4 SCHOLARS CROSS MODIRIVER GO TO MSAMO PICK UP 5 SCHOLARS TURN BACK TO KWALEJE PICK UP 5 SCHOLAS GO TO LEJE SCHOOL DROP OFF 10 SCHOLARS GO BACK TO NZAMA STORE PICK UP 5 SCHOLARS GO TO R 74 ROAD TURN LEFT TO OPHATHE PICK UP 5 SCHOLARS BACK TO MBALANE STORE PICK UP 5 SCHOLARS BACK TO R74 ROAD TURN LEFT TO MAUNT ENESTINA DROP OFF 5 SCHOLARS GO TO GREYTOWN SECONDARY SCHOOL DROP OFF 4 SCHOLARS GO TO TWK PARK THE VEHICLE AND RETURN USING THE SAME ROUTE.

		transport Department: Transport Province of KwaZulu-Natal		GAZETTE LGKZNG12-2018-JUL REGION: ALL
1)		Number: APP0100831	2)	Gazette Number: LGKZNG12-2018-JUL
3)	Applicant: SI ID NO. 77050 Association:		4)	Applicant Address: 59 ANDREW STREET DURBAN KWA-ZULU NATAL 4000
5)	Existing Lice ID NO. 66071	ence Holder: EB MIYA 75691084	6)	Existing Licence Holder Address: 2256 FAST TREK EAST CATOR MANOR MAYVILLE 4091
7)	Type of appl	ication: NORMAL TRANSFER	8)	Operating Licence Number: LGKZN1303000938
9)	Vehicle Type	: MINIBUS	10)	1 X 15 (SEATED) + 0 (STANDING)
11)	Region: DUR	RBAN CENTRAL		
12.2	BELLAIR ROAD, LE LEFT INT ROAD, RI PROCEEI CANONG, CATO MA OFF-RAM LEFT INT ROAD AN VICTORIA STREET, OFF-RAM LEFT INT ROAD AN	ROAD, RIGHT INTO JAN SMUTS HIGHWA FT INTO AN ON-RAMP TO THE WESTER O AN OFF-RAMP TO BEREA ROAD NORT GHT INTO MARKET ROAD, RIGHT INTO I D TO THE END POINT AT CANONGATE S ATE ROAD SOUTH TAXI RANK (DURBAN NOR. INTO CANONGATE ROAD, INTO W IP TO BRICKFIELD ROAD, LEFT INTO BRI O BELLAIR ROAD, RIGHT INTO WIGGINS ID PROCEED TO RANK NO:70 ON DUNBA PTO STARTING POINT: RANK NO:70 (DU A STREET, RIGHT INTO QUEEN STREET, INTO CANONGATE ROAD, INTO THE WE IP TO BRICKFIELD ROAD, LEFT INTO BRI O BELLAIR ROAD, RIGHT INTO THE WE IP TO BRICKFIELD ROAD, LEFT INTO BRI O BELLAIR ROAD, RIGHT INTO WIGGINS ID PROCEED TO RANK NO:70 ON DUNBA	AY, LEFT IN FREEN (H, ALON LEOPOLI SOUTH TA D TO STA ESTERN ICKFIELI S ROAD, I AR ROAE STERN I ICKFIELI S ROAD, I AR ROAE	ARTING POINT: RANK NO:70 (DURBAR ROAD) I FREEWAY (N3), WESTBOUND, LEFT INTO AN D ROAD, RIGHT INTO JAN SMUTS HIGHWAY, LEFT INTO DUNBAR ROAD, ALONG DUNBAR D.RETURN JOURNEY - FROM VICTORIA STREET ROAD) CATO MANOR.FROM PICK UP POINT ON NTO RUSSEL STREET, LEFT INTO LEOPOLD FREEWAY (N3) WESTBOUND, LEFT INTO AN D ROAD, RIGHT INTO JAN SMUTS HIGHWAY, LEFT INTO DUNBAR ROAD, ALONG DUNBAR
	TAXI STO FROM RA BELLAIR ROAD, LE INTO AN ROAD SO STREET F SOLDIER	OP) NK NO.70 ON DURBAR ROAD, ALONG D ROAD, RIGHT INTO JAN SMUTS HIGHWA FT INTO AN ONRAMP TO THE WESTERI OFF-RAMP T BEREA ROAD NORTH, RIGI DUTH, INTO BEREA ROAD, INTO WEST S	UNBAR I AY, LEFT N FREEV HT INTO TREET L END OF I JNBAR F	ROAD, RIGHT INTO WIGGINS ROAD, LEFT INTO INTO BRICKFIELD ROAD, LEFT INTO RANDLES VAY (N3), EASTBOUND, ALONG THE N3, LEFT BOTANIC GARDENS ROAD, LEFT INTO BEREA EFT INTO FIELD STREET LEFT INTO QUEENS POINT ON VICTORIA STREET OPPOSITE





Department:

GAZETTE

LGKZNG12-2018-JUL

REGION: ALL

Transport Province of KwaZulu-Natal

PROCEED TO RANK NO: 70 ON DUNBAR ROAD.

12.4 FROM RANK NO.70 DUNBAR ROAD, ALONG DUNBAR ROAD, CROSS OVER BOOTH ROAD, INTO RIDGE VIEW ROAD, LEFT INTO SUNDERLAND ROAD, LEFT INTO UMKUBAAN DRIVE, RETURN ALONG UMKUBAAN DRIVE, RIGHT INTO RIDGE VIEW ROAD, RIGHT INTO BOOTH ROAD, LEFT INTO BELLAIR ROAD, AND PROCEED ALONG BELLAIR ROAD TO THE RANK ON BELLAIR ROAD, AND PROCEED ALONG BELLAIR ROAD. RIGHT INTO JAN SMUTS HIGHWAY. LEFT INTO BRICKFIELD ROAD. LEFT INTO RANDLES ROAD, LEFT INTO AN ON-RAMP TO THE WESTERN FREEWAY (N3), EASTBOUND, ALONG THE N3, LEFT INTO AN OFF-RAMP TO BEREA ROAD NORTH INTO OLD DUTCH ROAD, RIGHT INTO MARKET STREET, RIGHT INTO LEOPOLD STREET, INTO CANONGATE SOUTH TAXI RANK. ALTERNATIVE RIGHT INTO BOTANIC GARDENS ROAD. LEFT INTO BEREA ROAD SOUTH. INTO BEREA ROAD. INTO WEST STREET, LEFT INTO FIELD STREET, LEFT INTO QUEEN STREET, RIGHT INTO VICTORIA STREET TO THE END POINT ON VICTORIA STREET OPPOSITE SOLDIERS WAY BUS RANK AND RETURN AS PER 4.2 OR 4.4 RETURN FROM VICTORIA STREET TAXI STOP TO STARTING POINT: RANK NO: 70 (DUNBAR ROAD) CATO MANORS FROM PICK UP POINT ON VICTORIA STREET, RIGHT INTO QUEEN STREET, RIGHT INTO RUSSEL STREET, LEFT INTO LEOPOLD STREET, INTO CANONGATE ROAD INTO THE WESTERN FREEWAY (N3), WESTBOUND, LEFT INTO AN OFF-RAMP TO BRICKFIELD ROAD, LEFT INTO BRICKFIELD, RIGHT INTO JAN SMUTS HIGHWAY, LEFT INTO BELLAIR ROAD, RIGHT INTO WIGGINS ROAD, LEFT INTO DUNBAR ROAD, ALONG DUNBAR ROAD AND PROCEED TO RANK NO: 70 DUNBAR. INTO GALE STREET, RIGHT INTO MOORE ROAD, LEFT INTO WARWICK AVENUE, JALONG WARWICK AVENUE, LEFT INTO CANONGATE ROAD AND PROCEED TO CANONGATE SOUTH TAXI RANKI AND **RETURN AS PER 4.2** FROM CANONGATE SOUTH TAXI RANK, INTO CANONGATE ROAD, INTO WESTERN FREEWAY N3, WESTBOUND, LEFT INTO CANONGATE ROAD, INTO AN OFF-RAMP TO BRICKFIELD ROAD, RIGHT INTO JAN SMUTS HIGHWAY, LEFT INTO BELLAIR ROAD PROCEED LEFT INTO BOOTH ROAD, LEFT INTO RIDGE VIEW ROAD, LEFT INTO SUNDERLAND ROAD, LEFT INTO UMKUBAAN DRIVE, RETURN ALONG UMKUBAAN DRIVE, RIGHT INTO RIDGE VIEW ROAD, ACROSS BOOTH ROAD INTO DUNBAR ROAD AND

		transport Department: Transport Province of KwaZulu-Natal		GAZETTE LGKZNG12-2018-JUL REGION: ALL
1)	Application N	Number: APP0100846	2)	Gazette Number: LGKZNG12-2018-JUL
3)	ID NO. 80032) MLOTSHWA 45624081 KLIPRIVER TAXI ASSOCIATION	4)	Applicant Address: P.O BOX 7223 LADYSMITH 3370
5)	Existing Lice ID NO. 51011	nce Holder: BK MLOTSHWA 55648083	6)	Existing Licence Holder Address: LADYSMITH 3370
7)	Type of appl i CONVERSIO	cation: DECEASED TRANSFER AND N	8)	Operating Licence Number: 255580
9)	Vehicle Type	: MINIBUS	10)	1 X 15 (SEATED) + 0 (STANDING)
11)	Region: UTH	UKELA		
12.1	PASSENG PASSENG TURN LEF ALEXAND OR FROM	T INTO PORT ROAD, ALONG PORT ROAD RA STREET, TURN RIGHT INTO LYELL ST	oad, ^v Ito R [.] , turi Reet,	
	STREET, ROAD OR STREET, INTO WA ^T WATERSI	FROM LYELL STREET TAXI RANK, TURN TURN RIGHT INTO PORT ROAD, TURN RIG) King Left (Ht in Loae	STREET, ALONG KING STREET, INTO PORT QUEEN STREET, TURN LEFT INTO KEATE TO R103 HARRISMITH ROAD, TURN RIGHT O AND LOAD PASSENGERS, PROCEED ALONG

		transport Department: Transport Province of KwaZulu-Natal		GAZETTE LGKZNG12-2018-JUL REGION: ALL
1)	Ар	oplication Number: APP0100891	2)	Gazette Number: LGKZNG12-2018-JUL
3)	ID.	oplicant: CD MHLUNGU NO. 6307050814089 ssociation: M.N.R (UMLAZI WEST) TAXI ASSOCIATIC	4) DN	Applicant Address: BB 672 ISANDLWANA CLOSE UMLAZI KWAZULU NATAL 4031
5)		tisting Licence Holder: TE MHLUNGU NO. 5910125343082	6)	Existing Licence Holder Address: BB 672 ISANDLWANA CLOSE UMLAZI KWAZULU NATAL 4031
7)		pe of application: DECEASED TRANSFER AND NEW PERATING LICENCE AND CONVERSION	V 8)	Operating Licence Number: 1257564
9)	Ve	hicle Type: MINIBUS	10)	1 X 15 (SEATED) + 0 (STANDING)
11)	Re	egion: NINGIZMU 2		
12.1		KZNBRCDBN001710, ROUTE 10A (IV) DALTON TAX SWALES OFF-RAMP, RIGHT INTO SOUTH COAST F ROAD, GALE STREET, MOORE ROAD, RIGHT INTO RANK. ALTERNATIVELY SOUTH COAST ROAD, WE ROAD, INTO WILLIAMS ROAD / SYDNEY ROAD, INT CLAIRWOOD VIA MONTCLAIR - MANGOSUTHU HIG PENDLEBURY ROAD, RIGHT INTO LEISCESTER RO (INTO MONTCLAIR ROAD, RIGHT INTO WOOD ROA BLAMEY ROAD, RIGHT INTO SOUTH COAST ROAD MANGOSUTHU HIGHWAY, OLD SOUTH COAST ROAD MANGOSUTHU HIGHWAY, OLD SOUTH COAST ROAD RESTRICTION : NO PICKING UP OF PASSENGERS PENDLEBURY ROAD UNTIL REACHING SOUTH CO (SOUTHERN FREEWAY), HIMALAYAS OFF- RAMP I LEFT INTO TARA ROAD INTO WESELEY ROAD LEFT I (M16) AND PROCEED TO SOUTH COAST ROAD AN RICHARDSON ROAD INTO WESELEY ROAD LEFT I (M16) AND PROCEED TO SOUTH COAST ROAD LE MANGOSUTHU HIGHWAY AND PROCEED TO STAF IN REVERSE. CONDITIONS: NO PICKING UP OF PA DESTINATED FOR UMLAZI.	ROAD, II SYDNE SLEY R FO DALT GHWAY, DAD, LE D, INTO D, MANG DAD, SO T INTO INTO SE ND PRO ND PRO NTO LIC FT INTC RTING P	NTO EDWIN SWALES VC DRIVE, INTO UMBILO EY ROAD / WILLIAMS ROAD TO DALTON TAXI OAD, MAYDON ROAD, LEFT INTO MOORE ON TAXI RANK. (V) CLAIRWOOD: (A) LEFT OLD SOUTH COAST, LEFT INTO FT INTOP KENYON HOWDEN ROAD, RIGHT ROLAND CHAPMAN DRIVE, RIGHT INTO OSUTHU HIGHWAY UMLAZI (B) CLAIRWOOD UTH COAST ROAD, RIGHT INTO SIRDAR ROAD, MANGOSUTHU HIGHWAY UMLAZI. I THE MONTCLAIR ARE FROM ENTERING OAD. (VII) BLUFF MANGOSUTHU HIGHWAY, M4 RVICES ROAD RIGHT INTO DURANTA ROAD CEED RIGHT INTO TARA ROAD, INTO GHTHOUSE ROAD LEFT INTO BLUFF ROAD O SOUTH COAST ROAD RIGHT INTO ONT AS PER THE FORWARD ROUTE ROUTE
12.2	2	DURBAN TO UMLAZI (A,B,C & W) FROM THE TAXI RANK ON RUSSELL STREET, ALO INTO MARKET ROAD, INTO CHIEF ALBERT LUTHU (M30) OFF RAMP, INTO MANGOSUTHU HIGHWAY, PROCEED ALONG ANY OF ROUTES (1) OR (2) IN R EZINMBUZINI TO UMLAZI (A, B, C & W) FROM EZIMBUZINI TAXI RANK, RIGHT INTO PRINC ROAD, LEFT INTO MANGOSUTHU HIGHWAY, RIGH VENIYENI ROAD AND PROCEED ALONG ROUTES	LI FREE RIGHT I REVERS E MCW.	WAY (M4), INTO MANGOSUTHU HIGHWAY NTO SOLOMON MAHLANGU ROAD, AND E TO THE STARTING POINT. AYIZENI ROAD, INTO SIBUSISO MADAKANE SOLOMON MAHLANGU ROAD, LEFT INTO

	transport Department: Transport Province of KwaZulu-Natal	GAZETTE LGKZNG12-2018-JUL REGION: ALL
12.3	UMLAZI TO DURBAN.	
	 (I)PINE STREET NORTH TAXI RANK INTO THE M4, RIGHT INTO WEST STREET (II)UNIVERSITY AVENUE TAXI RANK INTO M4, LEFT INTO MOORE ROAD, W STREET, SOLDIERS WAY, PINE STREET, RUSSELL STREET, LEOPOLD RO ROAD, UNIVERSITY AVENUE TAXI RANK. (III)POINT ROAD INTO WEST STREET, RIGHT INTO POINT ROAD, WATERF ROAD, INTO SHEPSTONE STREET, BAY TERRACE, STANGER STREET, PI AVENUE OR PINE STREET. (IV) DALTON TAXI RANK: M4 (SOUTHERN FREEWAY), LEFT EDWIN SWALE SOUTH COAST ROAD, INTO EDWIN SWALES VC DRIVE, INTO UMBILO RO ROAD, RIGHT INTO SYDNEY ROAD/ WILLIAMS ROAD TO DALTON TAXI RANK COAST ROAD, WISELY ROAD, MAYDON ROAD, LEFT INTO MOORE ROAD, ROAD/SYDNEY ROAD, INTO DALTON ROAD TAXI RANK. (V)CLAIRWOOD (A) CLAIRWOOD VIA MONTCLAIR - MANGOSUTHU HIGHWAY, LEFT OLD S INTO PENDLEBURY ROAD, RIGHT INTO LEICESTER ROAD, LEFT INTO KE INTO MONTCLAIR ROAD, RIGHT INTO WOOD ROAD, INTO ROLAND CHAP BLAMEY ROAD, RIGHT INTO SOUTH COAST ROAD, MANGOSUTHU HIGHWAY 	WARWICK AVENUE, ALICE DAD, MARKET ROAD, SERVICE RONT, RETURN ALONG POINT NE STREET TO UNIVERSITY ES OFF -RAMP, RIGHT INTO AD, GALE STREET, MOORE NK. ALTERNATIVELY SOUTH , INTO WILLIAMS
	 INTO SIRDAR ROAD, AND RETURN ALONG SOUTH COAST ROAD, RIGHT I HIGHWAYUMLAZI. RESTRICTION : NO PICKING UP OF PASSENGERS WITHIN THE MONTCLA PENDLEBURY ROAD UNTIL REACHING SOUTH COAST ROAD. (VI) JACOBS: (A). MANGOSUTHU HIGHWAY, M4 (SOUTHERN FREEWAY), HIMALAYAS R DURANTA ROAD, LEFT INTO LANSDOWNE ROAD, RIGHT INTO LERWICK F CHAMBERLAIN ROAD, LEFT INTO BLUFF ROAD, LEFT INTO SOUTH COAST ROAD OR RET UMLAZI. (B). JACOBS VIA WERNA- MANGOSUTHU HIGHWAY, SOUTH COAST ROAD ROAD, CONTINUE ALONG HIMALAYAS ROAD AND CONTINUE AS PER RO (VII) BLUFF: MANGOSUTHU HIGHWAY, M4 (SOUTHERN FREEWAY), HIMALAYAS OFF-F RIGHT INTO DURANTA ROAD, LEFT INTO TARA ROAD, INTO GRAYS INN F INTO TARA ROAD, INTO RICHARSON ROAD, INTO WESELY ROAD LEFT IN INTO BLUFF ROAD (M16), AND PROCEED TO SOUTH COAST ROAD LEFT IN RIGHT INTO MANGOSUTHU HIGHWAY AND PROCEED TO STARTING POIN ROUTE IN REVERSE. 	AIR AREA FROM ENTERING ROAD OFF-RAMP, RIGHT INTO ROAD, LEFT INTO FURN ALONG SOME ROUTE TO D, RIGHT INTO HIMALAYAS UTE (A) ABOVE. RAMP INTO SERVICES ROAD, ROAD, AND PROCEED RIGHT ITO LIGHTHOUSE ROAD, LEFT INTO SOUTH COAST ROAD,
40.4	CONDITIONS: NO PICKING UP OF PASSENGERS ALONG THE ROUTE OTH	
12.4	FROM EMAWELENI TAXI RANK ALONG ANY OF THE ROUTES TO MANGOS MANGOSUTHU HIGHAY, INTO R102, LEFT INTO HIMALAYAS ROAD OFF R/ ROAD, LEFT INTO CHIEF ALBERT LUTHULI FREEWAY (M4), RIGHT INTO W POINT ROAD, RIGHT INTO BAY TERRACE, RIGHT INTO SHEPSTONE ROAI INTO RUSSELL STREET, AND PROCEED TO THE RANK IN RUSSELL STRE FROM EMAWELWENI TAXI RANK ALONG ANY OF THE ROUTES INTO AND HIGHWAY, LEFT INTO PRINCE MSHIYENI HOSPITAL AND RETURN, TURNI HIGHWAY, LEFT INTO SIBUSISO MDAKANE ROAD, INTO PRINCE MCWAYI EZIMBUZINI TAXI RANK AND RETURN TO EMAWELWENI TAXI RANK ALON REVERSE."4. RETURN JOURNEY: DURBAN TO UMLAZI (A,B,C & W) "FROM THE TAXI RANK ON RUSSELL ST	AMP, RIGHT INTO HIMALAYAS VEST STREET, RIGHT INTO D, LEFT INTO PINE STREET, ET ALONG MANGOSUTHU NG RIGHT INTO MANGOSUTHU ZENI ROAD, PROCEED TO NG THE SAME ROUTE IN
	STREET, LEFT INTO LEOPOLD STREET, INTO MARKET ROAD, INTO CHIEF (M4), INTO MANGOSUTHU HIGHWAY (M30) OFF RAMP, INTO MANGOSUTH SOLOMON MAHLANGU ROAD, AND PROCEED ALONG ANY OF ROUTES IN POINT. FROM EZIMBUZINI TAXI RANK, RIGHT INTO PRINCE MCWAYIZENI ROAD, ROAD, LEFT INTO MANGOSUTHU HIGHWAY, RIGHT INTO SOLOMON MAH VENIYENI ROAD AND PROCEED ALONG ROUTES (1) OR (2) TO THE STAR	F ALBÉRT LUTHULI FREEWAY HU HIGHWAY, RIGHT INTO N REVERSE TO THE STARTING INTO SIBUSISO MADAKANE ILANGU ROAD, LEFT INTO

PROVINSIALE KOERANT, 19 JULIE 2018

	transp		GAZETTE LGKZNG12-2018-JUL
Casison.	Province of	f KwaZulu-Natal	REGION: ALL
12.5	M.N.R. UMLAZI WEST	TAXI ASSOCIATION.	
	DURBAN METRO-DUF	RBAN METRO.	
	ROAD, LEFT INTO RO	OF NQEWELE ROAD AND UKHOZI ROAI DAD NO 804, INTO ZIHLAHLA ROAD, RIGI WAY AND PROCEED TO CNR RD 1202 A	
12.6		HIGHWAY, AND PROCEED TO CORNER	LAZI STATION), ALONG UKHOZI ROAD, LEFT OF ROAD 1202 AND MANGOSUTHU
12.7	ROAD, RIGHT INTO M	IANGOSUTHU HIGHWAY, LEFT INTO JO	D (UMLAZI STATION), ALONG NGQWELE SIAH DLAMINI ROAD, INTO ROAD NO.1102, IWAY AND PROCEED TO EZINDONGENI.
12.8	RIGHT INTO MANGOS LEFT INTOROAD NO. RIGHT INTO MPEVU F	SUTHU HIGHWAY, LEFT INTO JOSIAH DI	D (UMLAZI STATION), ALONG UKHOZI ROAD, LAMINI ROAD, RIGHT INTO MPEVU ROAD, U ROAD, LEFT INTO SCQALABA AVENUE, T INTO ROAD NO.1103, RIGHT INTO
12.9		OF NGQWELE ROAD AND UKHOZI ROAI 0.1103, LEFT INTO ROAD NO.1204 AND	D (UMLAZI STATION), ALONG NGQWELE PROCEED TO EZINDONGENI.
12.10	ROAD, LEFT INTO MA		D (UMLAZI STATION), ALONG NGQWELE DAD NO.1403, INTO ROAD NO.1203, RIGHT
12.11	LEFT INTO MANGOSU	JTHU HIGHWAY, RIGHT INTO ROAD NO. INTOPHILA NDWANDWE ROAD, LEFT II	
12.12	ROAD, INTO ROAD NO MAPHUTHA ROAD, AI MAPHITHA ROAD, AN	O.1103, RIGHT INTO MABHUDU ROAD, L ND RETURN ALONG MAPHITHA ROAD, L	D (UMLAZI STATION), ALONG NGQWELE LEFT INTO MQANGALA ROAD, RIGHT INTO LEFT INTO MQANGALA ROAD, RIGHT INTO LEFT INTO MQANGALA ROAD, RIGHT INTO DAD NO.1204 AND PROCEED TO
12.13	LEFT INTO MNAGOSU	IGQWELE ROAD AND UKHOZI ROAD (UN JTHU HIGHWAY, LEFT INTO ROAD NO. 4 ILANGU ROAD, LEFT INTO MANGOSUTH	MLAZI STATION), ALONG NGQWELE ROAD, 403, RIGHT INTO VENI YENI ROAD, RIGHT 1U HIGHWAY.
12.14	(A) EMAWELENI		GHWAY THEN: ND RETURN TO UMLAZI STATION ALONG
	AND RETURN TO UMI	ADING TO EMSHIYENI HOSPITAL DROPF LAZI STATION ALONG ANY OF THE ROU	PING OFF AND PICKING UP PASSENGERS JTES.
	STATION TO DROP O	NI ROAD, INTO ROAD NO 12, INTO OLD	SOUTH COAST ROAD, TO REUNION GOLD SOUTH COAST ROAD, INTO ROAD NO
	PROCEED ALONG AN	AXI RANK, INTO ROAD NO 12 INTO VENI NY ROUTES (1-9) ABOVE.	
12.15		AXI RANK IN UMLAZI (M.N.R. UMLAZI WE ILY. NO PICKING UP OR SETTING DOWN	EST) TO POINTS WITHIN THE PROVINCE OF N OF PASSENGERS EN ROUTE.

		transport Department: Transport Province of KwaZulu-Natal		GAZETTE LGKZNG12-2018-JUL REGION: ALL
12.16	FROM AL	L THE ROUTES (1 – 9) ABOVE IN	TO MANGOSUTHU HIGHWAY THEN.	
		MAWELENI: LEFT INTO ROAD NO STATION ALONG ANY OF THE F	D. 2003 AND PROCEED TO EMAWELE ROUTES ABOVE.	ENI AND RETURN TO
	10. (B.) UI AND PICk ABOVE.	MSHIYENI HOSPITAL: LEFT INTO (ING UP PASSENGERS AND RET) A ROAD LEADING TO EMSHIYENI H TURN TO UMLAZI STATION ALONG AI	OSPITAL DROPPING OFF NY OF THE ROUTES
	COAST R	OAD, TO REUNION STATION TO	TO VENI YENI ROAD, INTO ROAD NC DROP OFF PASSENGERS AND RETI ROCEED TO EZIMBUZINI TAXI RANK	JRN ALONG OLD SOUTH
	RETUR	RN.		
		IMBUZINI TAXI RANK, INTO ROA D ALONG ANY OF ROUTES (1-9)	D NO. 12 INTO VENI YENI, MANGOSU ABOVE.	JTHU HIGHWAY AND
		ILAZI TO DURBAN: TREET NORTH TAXI RANK: INTO) THE M4, RIGHT INTO WEST STREE	T, FIELD STREET, PINE
	STREET,		O M4, LEFT INTO MOORE ROAD, WAI E, RUSSEL, LEOPOLD ROAD, MARKE	
			NTO POINT ROAD, RIGHT INTO BAY TREET TO PINE STREET OR UNIVER	
	SOUTH C ROAD, RI COAST R	COAST ROAD, INTO EDWIN SWA GHT INTO SYDNEY ROAD / WILL	FREEWAY), LEFT EDWIN SWALES O LES VC DRIVE, INTO UMBILO ROAD, IAMS ROAD TO DALTON TAXI RANK. ROAD, LEFT INTO MOORE ROAD, INT (I RANK.	GALE STREET, MOORE ALTERNATIVELY SOUTH
	ÎNTO PEN INTO MOI	RWOOD VIA MONTCLAIR – MANG IDLEBURY ROAD, RIGHT INTO L NTCLAIR ROAD, RIGHT INTO WC	GOSUTHU HIGHWAY, LEFT OLD SOU EISCESTER ROAD, LEFT INTO KENY OOD ROAD, INTO ROLAND CHAPMAN ST ROAD, MANGOSUTHU HIGHWAY	ON HOWDEN ROAD, RIGHT I DRIVE, RIGHT INTO
			IAY, OLD SOUTH COAST ROAD, SOU G SOUTH COAST ROAD, RIGHT INTC	
		TION : NO PICKING UP OF PASS SURY ROAD UNTIL REACHING S	SENGERS WITHIN THE MONTCLAIR A OUTH COAST ROAD.	AREA FROM ENTERING
	(VI) JACO	BS:		
	DÚRANTA CHAMBEI SOME RC	A ROAD, LEFT INTO LANSDOWN RLAIN ROAD, LEFT INTO BLUFF DUTE TO UMLAZI.	HERN FREEWAY), HIMALAYAS ROAD E ROAD, RIGHT INTO LERWICK ROA ROAD, LEFT INTO SOUTH COAST RO	D, LEFT INTO DAD OR RETURN ALONG
			HIGHWAY, SOUTH COAST ROAD, RIC DAD AND CONTINUE AS PER ROUTE	

		transport Department: Transport Province of KwaZulu-Natal	GAZETTE LGKZNG12-2018-JUL REGION: ALL
12.17	UMLAZI T	TO PINETOWN.	
	11.1- VIA	NEW GERMANY.	
	RAMP RIG	GUTHU HIGHWAY, N2 FREEWAY, N3 (WESTERN FREEWAY), M13, LEF GHT INTO STAPLETON ROAD, LEFT INTO OLD MAIN ROAD, RIGHT IN EPSTONE ROAD, RIGHT INTO CROMPTON STREET, RIGHT INTO HILL RANK.	ITO ESKIM ROAD, LEFT
	11.2- OLC	D MAIN ROAD.	
	RAMP RIG	SUTHU HIGHWAY, N2 FREEWAY, N3 WESTERN FREEWAY, M13 LEFT GHT INTO STAPLETON ROAD, LEFT INTO OLD MAIN ROAD, LEFT INT TO HILL STREET AND PROCEED TO TAXI RANK.	
	11.3- WES	STMEAD.	
	INTO WE	UTHU HIGHWAY, N2 FREEWAY, N3 WESTERN FREEWAY, RIGHT INT STMEAD ROAD, RIGHT INTO ALBERT ROAD, LEFT INTO ALEXANDER RD ROAD, RIGHT INTO GILLITS ROAD, LEFT INTO RICHMOND ROAD, TO CROMPTON STREET, RIGHT INTO HILL STREET AND PROCEED	ROAD, LEFT INTO INTO OLD MAIN ROAD,
12.18		/AWELWENI TAXI RANK (ON ROAD 2003) ALONG ROAD 2003, LEFT IN TO ROAD NO.403 AND RETURN, RIGHT INTO SOLOMON MAHLANGU Y.	
12.19	ROAD, RI	MAWELENI TAXI RANK (ON ROAD 2003), ALONG ROAD 2003, RIGHT I IGHT INTO ROAD 336, RIGHT INTO ROAD NO.304, RIGHT INTO VENIY IN MAHLANGU, LEFT INTO MANGOSUTHU HIGHWAY.	
12.20	DALTON	TAXI RANK	
	INTO EDV	4 (SOUTHERN FREEWAY), LEFT EDWIN SWALES OFF-RAMP, RIGHT I WIN SWALES VC DRIVE, INTO UMBILO ROAD, GALE STREET, MOORE ROAD / WILLIAMS ROAD TO DALTON TAXI RANK.	NTO SOUTH COAST ROAD, E ROAD, RIGHT INTO
		ATIVELY SOUTH COAST ROAD, WESLEY ROAD, MAYDON ROAD, LEF LIAMS ROAD / SYDNEY ROAD, INTO DALTON TAXI RANK.	T INTO MOORE ROAD,
	PÉNDLEE	RWOOD: RWOOD VIA MONTCLAIR - MANGOSUTHU HIGHWAY, LEFT OLD SOUT BURY ROAD, RIGHT INTO LEISCESTER ROAD, LEFT INTOP KENYON NTCLAIR ROAD, RIGHT INTO WOOD ROAD, INTO ROLAND CHAPMAN ROAD, RIGHT INTO SOUTH COAST ROAD, MANGOSUTHU HIGHWAY	HOWDEN ROAD, RIGHT NDRIVE, RIGHT INTO
		RWOOD SUTHU HIGHWAY, OLD SOUTH COAST ROAD, SOUTH COAST ROAD, SURN ALONG SOUTH COAST ROAD, RIGHT INTO MANGOSUTHU HIGH	,
		TION : NO PICKING UP OF PASSENGERS WITHIN THE MONTCLAIR A BURY ROAD UNTIL REACHING SOUTH COAST ROAD.	RE FROM ENTERING
	(VII) BLUF	-F	
	ROAD RIG RIGHT IN ROAD LE COAST R	ANGOSUTHU HIGHWAY, M4 (SOUTHERN FREEWAY), HIMALAYAS OF GHT INTO DURANTA ROAD LEFT INTO TARA ROAD INTO GRAYS INN TO TARA ROAD, INTO RICHARDSON ROAD INTO WESELEY ROAD LE FT INTO BLUFF ROAD (M16) AND PROCEED TO SOUTH COAST ROAI COAD RIGHT INTO MANGOSUTHU HIGHWAY AND PROCEED TO STAF CD ROUTE IN REVERSE.	ROAD AND PROCEED EFT INTO LIGHTHOUSE D LEFT INTO SOUTH
	CONDITIC FOR UML	ONS: NO PICKING UP OF PASSENGERS ALONG THE ROUTE OTHER AZI.	THAT THOSE DESTINATED



GAZETTE LGKZNG12-2018-JUL

REGION: ALL

FROM APPROVED MUNICIPALI RANK A IN ISIPINGO NORTH ONTO OLD MAIN ROAD ISIPINGO, RIGHT ONTO OLD SOUTH COAST ROAD, RIGHT ONTO SOUTH COAST ROAD DIRECT TO APPROVED MUNICIPAL RANK ?32? IN MOBENI DROPPING AND PICKING PASSENGERS AND RETURN.ALTERNATIVE ROUTE:1.2. FROM APPROVED MUNICIPAL RANK ?A? IN ISIPINGO NORTH ONTO OLD MAIN ROAD ISIPINGO RIGHT ONTO POROSPECTON ROAD, LEFT ONTO SOUTH COAST ROAD, DIRECT TO APPROVED MUNICIPAL RANK ?32? IN MOBENI DROPPING AND PICKING PASSENGERS AND RETURN.
FROM APPROVED MUNICIPAL RANK A IN ISIPINGO NORTH ONTO OLD MAIN ROAD ISIPINGO, RIGHT ONTO PROSPECTON ROAD, LEFT ONTO SOUTH COAST ROAD, LEFT ONTO PENDLE BURY ROAD, RIGHT ONTO LEICESTER, LEFT ONTO CROWE ROAD TO CLAIRWOOD HOSPITAL DROPPING AND PICKING PASSENGERS AND RETURN.
CORNER OF NGQWELE ROAD AND UKHOZI ROAD UMLAZI STATION - DURBAN (PINE STREET TAXI RANK).
FROM THE CORNER OF NGWELE ROAD AND UKHOZI ROAD (UMLAZI STATION) ALONG UKHOZI ROAD RIGHT INTO MANGOSUTHU HIGHWAY LEFT INTO JOSIAH DLAMINI ROAD RIGHT INTO MPEVU ROAD LEFT INTO ROAD NO 108075 AND RETURN LEFT TO MPEVU ROAD LEFT INTO SOQALABA AVENUE INTO SIQANDU ROAD AND RETURN ALONG SINQANDU INTO SOQALABA AVENUE RIGHT INTO MPEVU ROAD RIGHT INTO ROAD NO 1002 LEFT INTO ROAD 1103 RIGHT INTO MANGOSUTHU HIGHWAY AND PROCEED TO EZINDONDENI OFF LOAD AND LOAD TURN INTO THE M4 RIGHT INTO WEST STREET, FIELD STREET TO PINE TAXI RANK.
CORNER OF NGQWELE ROAD AND UKHOZI ROAD UMLAZI STATION - DURBAN (UNIVERSITY AVENUE TAXI RANK).
FROM THE CORNER OF NGWELE ROAD AND UKHOZI ROAD (UMLAZI STATION) ALONG NGQWELE ROAD LEFT INTO ROAD NO 1204 AND PROCEED TO EZINDONGENI OFFLOAD AND LOAD TURN INTO M4 LEFT INTO MOORE ROAD WARWICK AVENUE, ALICE STREET RIGHT INTO GREY STREET, PINE STREET, RUSSEL ROAD, LOPOLD ROAD, MARKET, SERVICE ROAD, UNIVERSITY AVENUE TAXI RANK.
. CORNER OF NGQWELE ROAD AND UKHOZI ROAD UMLAZI STATION – JACOBS.
FROM THE CORNER OF NGWELE ROAD AND UKHOZI ROAD (UMLAZI STATION) ALONG NGQWELE ROAD LEFT INTO ROAD NO 804, INTO ZIHLAHLA ROAD, RIGHT INTO UKHOZI ROAD, LEFT INTO MANGOSUTHU HIGHWAY AND PROCEED TO CORNER OF ROAD NO 1202 AND MANGOSUTHU HIGHWAY (EZINDONGENI) OFFLOAD AND LOAD, INTO MANGOSUTHU HIGHWAY, M4(SOUTHERN FREEWAY), HIMALAYAS ROAD OFF RAMP, RIGHT INTO DURANTA ROAD, LEFT INTO LANSDOWNE ROAD, RIGHT INTO LERWICK ROAD, LEFT INTO CHAMBERLAIN ROAD, LEFT INTO BLUFF ROAD, LEFT INTO SOUTH COAST ROAD AND RETURN ALONG THE SAME ROUTE. 11.B. JACOBS VIA WEMA: MANGOSUTHU HIGHWAY, SOUTH COASTS ROAD, RIGHT INTO HIMALAYAS ROAD AND CONTINUE AS PER ROUTE (A) ABOVE.
CORNER OF NGQWELE ROAD AND UKHOZI ROAD UMLAZI STATION - CLAIRWOOD.
FROM THE CORNER OF NGWELE ROAD AND UKHOZI ROAD (UMLAZI STATION) ALONG NGQWELE ROAD INTO ROAD 1103, RIGHT INTO SIMELANE ROAD INTO MUGABE ROAD, RIGHT INTO SOUTH SPINAL ROAD PROCEED TO UMLAZI CC.
RETURN ALONG SOUTH SPINAL ROAD, LEFT INTO MUGABE ROAD INTO SIMELANE ROAD, RIGHT INTO ROAD NO 1103, LEFT INTO ROAD NO 1103, LEFT INTO ROAD 1204 AND PROCEED TO EZINDONGENI OFF LOAD AND LOAD. INTO MANGOSUTHU HIGHWAY, LEFT INTO OLD SOUTH COAST ROAD, LEFT INTO PENDLEBURY ROAD, RIGHT INTO LEICHESTER ROAD, LEFT INTO KENYON HOWDEN ROAD, RIGHT IONTO MONCLAIR ROAD, RIGHT INTO WOOD ROAD, INTO ROLAND CHAMPAN DRIVE, RETURN IN REVERSE.

PROVINSIALE KOERANT, 19 JULIE 2018

		transport Department: Transport Province of KwaZulu-Natal		GAZETTE LGKZNG12-2018-JUL REGION: ALL
12.27	. CORNEF	R OF NGQWELE ROAD AND	UKHOZI ROAD UMLAZI STATION, SPRING	GFIELD PARK.
	ROAD, RI INTO ROA AND LOAI (M21) TO DESIGNA LAKE TO LEFT ONT CONDITIC AND SEA	GHT INTO MANGOSUTHU H AD 1103, RIGHT INTO MANG D PROCEED FROM MANGO SPRINGFIELD INDUSTERIA TED TAXI STOPS AND TURN INANDA ROAD (M21) AT RO TO N2 AND RETURN TO UMI DNS: NO PASSENGER MAY COW LAKE ROAD OTHER TI	DAD AND UKHOZI ROAD (UMLAZI STATIO IIGHWAY, LEFT INTO JOSIAH DLAMINI RO OSUTHU HIGHWAY AND PROCEED TO E SUTHU HIGHWAY INTO ANS ALONG N2, L AREA, DROPPING OFF PASSENGERS A N LEFT INTO SEACOW LAKE ROAD AND CHDALE PARK INTERSECTION TURN RIC LAZI ALONG THE SAME ROUTE IN REVER BE PICKED UP AT SPRINGFIELD PARK O HAN THOSE DESTINED FOR UMLAZI.	DÁD, INTO ROAD 1102, LEFT ZINDONGENI, OFFLOAD RIGHT INTO INANDA ROAD AND PICKING UP AT RETURN ALONG SEACOW GHT INTO INANDA ROAD, RSE. R ALONG INANDA ROAD
12.28	CORNER	OF NGQWELE ROAD AND	UKHOZI ROAD UMLAZI STATION? DURBA	AN (ALTERNATIVE).
	ROAD LEI ROAD NO HIGHWAY RIGHT IN	FT INTO MANGOSUTHU HIG 1204 AND PROCEED TO E2 1 INTO M4 INTO WEST STRE	DAD AND UKHOZI ROAD (UMLAZI STATIC GHWAY RIGHTR INTO ROAD 1403, INTO R ZINDONGENI OFF LOAD AND LOAD LEFT EET RIGHT INTO TO POINT ROAD, RIGHT FT INTO PINE STREET TO PINE STREET EVERSE.	OÁD 1203, RIGHT INTO INTO MANGOSUTHU INTO BAY TERRACE,
12.29	CORNER	OF NGQWELE ROAD AND	UKHOZI ROAD UMLAZI STATION - WEST	MEAD(PINETOWN).
	INTO ROA FREEWAY RIGHT IN GILLITS R RIGHT IN	AD 1103, LEFT INTO ROAD 1 Y, N3 (WESTERN FREEWAY TO ALBERT ROAD, LEFT IN ROAD, LEFT INTO RICHMON	OAD AND UKHOZI ROAD (UMLAZI STATIO 024 AND PROCEED TO EZINDONGENI OI), RIGHT INTO RICHMOND ROAD, LEFT IN TO ALEXANDRA ROAD, LEFT INTO TRAFF D ROAD, INTO OLD MAIN ROAD, RIGHT IN CEED TO TAXI RANK AND PROCEED TO T SE	FFLOAD AND LOAD. N2 NTO WESTMEAD ROAD, FORD ROAD, RIGHT INTO NTO CROMPTON STREET,
12.30	CORNER	OF NGQWELE ROAD AND	UKHOZI ROAD UMLAZI STATION – PINET	OWN.
	LEFT INTO HIGHWAY FREEWAY MAIN ROA	O MAGOSUTHU HIGHWAY A (EZINDONGENI) OFF LOAD Y), M13, LEFT INTO EDEN R AD, RIGHT INTO ESCOM RO TO HILL STREET AND PROC	DAD AND UKHOZI ROAD (UMLAZI STATIC ND PROCEED TO CORNER OF ROAD 12 AND LOAD, MANGOSUTHU HIGHWAY, N OAD OFF RAMP, RIGHT INTO STAPLETOI AD, LEFT INTO SHEPSTONE ROAD, RIGH CEED TO TAXI RANK AND RETURN ALON	02 AND MANGOSUTHU 2 FREEWAY, N3 (WESTERN N ROAD, LEFT INTO OLD IT INTO CROMPTON ROAD,
12.31	.CORNER	OF NGQWELE ROAD AND	UKHOZI ROAD UMLAZI STATION - ALTER	NATIVE PINETOWN.
	INTO MAN INTO ROA SINQAND MPEVU R AND PRO LEFT EDE CROMPTO ALONG TI	NGOSUTHU HIGHWAY, LEF AD 108075 AND RETURN, LE U ROAD AND RETURN ALO OAD, RIGHT INTO ROAD 10 CEED TO EZINDONGENI, O EN ROAD OFF RAMP, RIGHT ON STREET, RIGHT INTO HI HE SAME ROUTE IN REVER		TO MPEVU ROAD , LEFT ALABA AVENUE INTO AVENUE, RIGHT INTO MANGOSUTHU HIGHWAY ESTERN FREEWAY), M13, D MAIN ROAD, LEFT INTO RANK AND RETURN
12.32	CORNER	OF NGQWELE ROAD AND L	JKHOZI ROAD UMLAZI STATION - EMAWE	ELENI.
	LEFT INT HIGHWAY OFF LOAI	O ROAD 804 INTO ZIHLAHLA AND PROCEED TO CORNE	AND UKHOZI ROAD (UMLAZI STATION) A ROAD RIGHT INTO UKHOZI ROAD LEFT ER OF ROAD 1202 AND MANGOSUTHU HI TO ROAD NO 2003 AND PROCEED TO EM PUTES BELOW.	INTO MANGOSUTHU GHWAY (EZINDONGENI)

		transport Department: Transport Province of KwaZulu-Natal		GAZETTE LGKZNG12-2018-JUL REGION: ALL
12.33	CORNER	OF NGQWELE ROAD AND U	KHOZI ROAD UMLAZI STATION - EZIMBI	UZINI.
	RIGHT IN INTO ROA AND LOA REUNION	TO MANGOSUTHU HIGHWA` AD NO 1103 RIGHT INTO MAI D TURN RIGHT INTO VENI Y	AD AND UKHOZI ROAD (UMLAZI STATIO Y LEFT INTO JOSAIH DLAMINI ROAD, INT NGOSUTHU HIGHWAY AND PROCEED TO ENI ROAD INTO ROAD NO 12 INTO OLD S SSENGERS AND RETURN ALONG OLD S IBUZINI TAXI RANK.	O ROAD NO 1102 LEFT O EZINDONGENI OFF LOAD SOUTH COAST ROAD TO
12.34	CORNER	OF NGQWELE ROAD AND U	KHOZI ROAD UMLAZI STATION - EMSHIY	YENI HOSPITAL.
	TURN LEI MANGOS TO MSHI	FT INTO MANGOSUTHU HIG UTHU HIGHWAY (EZINDONG	AD AND UKHOZI ROAD (UMLAZI STATIO HWAY AND PROCEED TO CORNER OF R SENI) OFF LOAD AND LOADTURN LEFT II DFF AND PICKING UP PASSENGERS ANI E BELOW.	OAD NO 1202 AND NTO THE ROAD LEADING
12.35	CORNER	OF NGQWELE ROAD AND U	KHOZI ROAD UMLAZI STATION - DALTO	N ROAD TAXI RANK.
	ROAD LE 1403, LEF EZINDON FREEWA DRIVE, IN TO DALT	FT INTO MANGOSUTHU HIG T INTO PHILA NDWANDWE GENI OFF LOAD AND LOAD, Y) LEFT INTO EDWIN SWALE ITO UMBILO ROAD, GALE ST ON TAXI RANK ALTERNATIV ORE ROAD INTO WILLAMS F	DAD AND UKHOZI ROAD (UMLAZI STATIC HWAY, RIGHT INOT ROAD 1204, LEFT IN ROAD, LEFT INTO MANGOSUTHU HIGHW LEFT INTO MANGOSUTHU HIGHWAY IN ES OFF RAMP, INTO SOUTH COAST ROA REET, MOORE ROAD, RIGHT INTO SYNE ELY SOUTH COAST ROAD, WISLEY ROA ROAD/SYDNEY ROAD TO DALTON TAXI R	TÓ ROAD 1203, INTO ROAD VAY AND PROCEED TO TO M4(SOUTHERN D INTO EDWIN SWALES VC EY ROAD/WILLIAMS ROAD D, MAYDON ROAD, LEFT
12.36	.CORNER	R OF NGQWELE ROAD AND U	JKHOZI ROAD UMLAZI STATION - BLUFF	
	LEFT INT INTO SOL M4(SOUT LEFT INT ROAD, LE COAST R TO THE S	O MANGOSUTHU HIGHWAY, OMON MAHLANGU ROAD, L HERN FREEWAY), HIMALAY O TARA ROAD, INTO GRAY'S FT INTO LIGHT HOUSE ROA OAD, LEFT INTO SOUTH CO TARING POINT AS PER FOF	AD AND UKHOZI ROAD (UMLAZI STATIO LEFT INTO ROAD NO 403 RIGHT INTO VI EFT INTO MANGOSUTHU HIGHWAY, MA S OFF RAMP INTO SERVICES ROAD RIG S INN ROAD AND PROCEED RIGHT INTO AD, LEFT INTO BLUFF ROAD (M16), AND I AST ROAD RIGHT INTO MANGOSUTHU H WARD ROUTE IN REVERSE.CONDITION THER THEN THOSE DESTINED FOR UML	ENI YENI ROAD, RIGHT NGOSUTHU HIGHWAY HT INTO DURANTA ROAD, TARA ROAD INTO WESLEY PROCEED TO SOUTH HIGHWAY AND PROCEED : NO PICKING UP OF
12.37	CORNER	R OF NGQWELE ROAD AND U	JKHOZI ROAD UMLAZI STATION - SOUTH	I COAST ROAD.
	ROAD IN MAPHUTI MAPHUTI ROAD NC MANGOS AND RET IN REVEF	TO ROAD 1103,RIGHT INTO I HA ROAD AND RETURN ALO HA ROAD AND RETURN ALO 1103, LEFT INTO ROAD NO UTHU HIGHWAY, OLD SOUT URN ALONG SOUTH COAST RSE.	DAD AND UKHOZI ROAD (UMLAZI STATIC MABHUDA ROAD, LEFT INTO MQANGALA NG MAPHUTHA ROAD, LEFT INTO MQAN NG NAPHUTHA ROAD, RIGHT INTO MAB 1204 AND PROCEED TO EZINDONGENI H COAST ROAD, SOUTH COAST ROAD, ROAD, RIGHT INTO MANGOSUTHU HIGI	N ROAD, RIGHT INTO NGALA ROAD, RIGHT INTO HUDA ROAD, RIGHT INTO OFFLOAD AND LOAD INTO RIGHT INTO SIRDAR ROAD HWAY TO UMLAZI,RETURN
		BURY ROAD UNTIL REACHIN		

	transport Department: Transport Province of KwaZulu-Natal		GAZETTE LGKZNG12-2018-JUL REGION: ALL
1)	Application Number: APP0100921	2)	Gazette Number: LGKZNG12-2018-JUL
3)	Applicant: DM MLOTHSWA ID NO. 5511210396082 Association: SIZWE TAXI ASSOCIATION	4)	Applicant Address: P.O BOX 1677 NEWCASTLE 2952
5)	Existing Licence Holder: NOT APPLICABLE ID NO. NOT APPLICABLE	6)	Existing Licence Holder Address: NOT APPLICABLE
7)	Type of application: NEW OPERATING LICENCE	8)	Operating Licence Number: 1275062
9)	Vehicle Type: MINIBUS	10)	1 X 15 (SEATED) + 0 (STANDING)
11)	Region: AMAJUBA		
12.1	FROM TOP RANK TO MOVE BETWEEN OSIZWEN BRIDGE OF NTENDEKA RIVER. CONTINUE AND M INVERNESS AREA. PROCEED TILL SKRAAM ARE CROSS MBABANE RIVER NEAR SPOOKMILL FAR TILL BLACKBANK PRIMARY SCHOOL, FAIRBREEZ PROCEED TILL ANNIEVALE AREA TILL MDAKANE	MOVE BE A NEAR F M AND P ZE PRIMA	TWEEN MAFAHLAWANE AND (42) OR RAMLAN STORE AND PROCEED TILL YOU ROCEED TILL SPRINGBOKLAAGTE, PROCEED RY SCHOOL AND KILKEEL PRIMARY SCHOOL,
12.2	NEWCASTLE TO ULUNDI.		
	FROM NEWCASTLE TAXI RANK JOIN VOORTREK STREET,RIGHT INTO ALLEN STREET,TURN LEFT R34,TURN LEFT AT BLOOD RIVER TO R34 TOWA TURN RIGHT TO JOIN MEMOTH ROAD UNTIL INT RANK AND RETURN ALONG THE SAME ROUTE.	INTO N1 RDS STIL	1,TURN RIGHT TO JOIN P483,TURN RIGHT L WATER CONTINUE TOWARDS VRYHEID AND
12.3	NEWCASTLE TO VRYHEID		
	FROM SIZWE TAXI RANK IN NEWCASTLE JOIN V STREET RIGHT INTO ALLEN STREET CONTINUE UTRECHT ROAD RIGHT INTO R34 LEFT AT BLOO KERK STREET TO THE STATION TAXI RANK IN V TIME TABLE : AS AND WHEN REQUIRED TARIFF : AS PER AGREEMENT RESTRICTION : BETWEEN NEWCASTLE AND VR BETWEEN VRYHEID AND NEWCASTLE.	ALONG L D RIVER RYHEID A	ADYSMITH ROAD, LEFT INTO R23 RIGHT INTO TO R34 INTO VRYHEID CONTINUE ALONG AND RETURN OVER THE SAME ROUTE.
12.4	NEWCASTLE TO JOHANNESBURG.		
	FROM NEWCASTLE TAXI RANK, JOIN VOORTREP TO ALLEN STREET, TURN LEFT TO N11 TO R23 U STREET, TURN LEFTTO N11 TO R23 UNTIL PIENA GREYLINGSTRAD, BALFOUR, TURN RIGHT INTO N ANDERSON, TURN RIGHT TO RISSIK STREET, TU WANDERERS, INTO PARK CITY RANK.	NTIL PIEN AR STRE 13,TURN I	NAAR STREET, TURN LEFT TO ALLEN ET IN VOLKRUST TURN LEFT INTO R23, PASS NTO M2, OFF TO HARROW, INTO
	RETURN: FROM PARK CITY RANK, DEVILLIERS S INTO COMMISSIONER STREET,TURN LEFT INTO CONTINUE WITH SAME ROUTE.NEWCASTLE.		
12.5	FROM OSIZWENI TO MADADENI FROM OSIZWEN PUBLIC ROAD TRANSPORT TO JOIN P483 AT EM TO JOIN BR1.		
12.6	OSIZWENI TO MADADENI ALL SECTION AT OSIZV PASSING EMPOMPINI TEKU,KHUZANI THEN TUR BREUERY THEN USE ANY OTHER AUTHORISED CENTER,AMAJUBA REGIONAL OFFICE USE ALL I	N RIGHT PUBLIC T	TO JOIN BR2 INTO MADADENI PASSING RANSPORT ROUTE VIA MADADENI SHOPPING



Department: Transport **Province of KwaZulu-Nata**l GAZETTE LGKZNG12-2018-JUL REGION: ALL

12.7 OSIZWENI TO NEWCASTLE AND RETURNA. FROM OSIZWENI SECTION A,D&F VIA TOP RANK,WARD FIVE TOWARDS EMPOMPINI AND JOIN MAIN ROAD P483 JOIN N11 TURN RIGHT INTO ALLEN STREET TURN LEFT INTO KIRKLANDS STREET, TURN INTO VOORTREKKER STREET INTO NEWCASTLE TAXI RANK.RETURN: SAME AS FORWARD ROUTERESTRICTION: NO RESTRICTION TO AND FROM.B. FROM OSIZWENI SECTION C,D & F PASS MAKHANYA EMAFOUR, JAKKALSPAN AND JOIN P483 TURN N11,TURN RIGHT INTO ALLEN STREET LEFT INTO KIRKLAND STREET, TURN RIGHT INTO VOORTREKKER STREET INTO NEWCASTLE TAXI RANK.RETURN: SAME AS FORWARD ROUTE.RESTRICTION: NO RESTRICTION TO AND FROM.C. FROM OSIZWENI SECTION C,D & F EMATHANGINI,EMAROMENI, ESITOLO, ESIMBOMVINI, XOLANI TOWARDS EMPOMPINI AND JOIN P483, TURN RIGHT INTO HARDWICK STREET,LEFT INTO HARDING STREET,RIGHT INTO ALLEN STREET, LEFT INTO SUTHERLAND TURNRIGHT INTO VOORTREKKER STREET INTO NEWCASTLE TAXI RANK. RETURN:SAME AS FORWARD ROUTERESTRICTION TO AND FROM.D.FROM OSIZWENI SECTION C,D &F PASS KHUZANI, MANZANA , AND JOIN P483,TURN RIGHT INTO ASIPHEPE ROAD,ALBERT WESSELS ROAD,TURN RIGHT INTO HARDWICK STREET.LEFT INTO MURCHISON STREET.TURN RIGHT INTO VOORTREKKER STREET INTO NEWCASTLE TAXI RANK. RETURN:SAME AS FORWARD ROUTE, RESTRICTION:NO RESTRICTION TO AND FROM.E. FROM MNDOZO VIA DICKS,J OIN P483,TURN RIGHT INTO ASIPHEPHE ROAD ,INTO ALBERT WESSELS STREET, TURN RIGHT INTO FARRADAY STREET, RIGHT INTO HARDWICK STREET, LEFT INTO MURCHISON STREET, TURN RIGHT INTO VOORTREKKER STREET INTO NEWCASTLE TAXI RANK.RETURN:SAME AS FORWARD ROUTE. RESTRICTION: NO RESTRICTION TO AND FROM 12.8 ERMELO FROM NEWCASTLE TERMINUS TAXI RANK,INTO VOORTREKAAR,TURN LEFT INTO KIRKLAND STREET,TURN LEFT INTO ALLEN STREET,INTO P354T,INTO N11-4,PASS CHARLESTOWN,PASS VOLKRUST PASS AMERSFORT ENTR WITH N11 ROAD TO ERMELO WITH KERK STREET AND TURN RIGHT INTO ERMELO TAXI RANK 12.9 EMPANGENIFROM NEWCASTLE TAXI RANK, INTO VOORTREKKER STREET, TURN LEFT TO KIRKLAND STREET TURN RIGHT TO ALLEN STREET VIA ARBOR PARK SURBURBS TURN LEFT INTO N11 ROAD,TURN RIGHT TO P486 VIA BLAUCHBOSCH TO UTRECHT,TURNRIGHT TO UTRECHT ROAD, INTERSECTION ENTER P41(R34), TURN LEFT AT BLOOD RIVER ON P41(R33) AND R34 VIA STILWATER BP GARAGE TO VRYHEID, TURN RIGHT AT CROSS ROADS TO PP523(R34) VAI-VRYHEID,PASS MELMOTH,TURN LEFT TO ENKWALINI NDUNDULU AREA,INTO P47(R34) INTO EMPANGENI MAIN ROAD, TURN RIGHT AT BOXER SHOPPING CENTRE 'A' TAXI RANK EMPANGENI. PONGOLA FROM NEWCASTLE TAXI RANK, PROCEED STRAIGHT ACROSS TERMINUS STREET, INTO 12.10 VOORTEKKER STREET,TURN LEFT TO KIRKLAND STREET,TURN RIGHT TO ALLEN STREET,VIA ARBOR PARK SURBURB TURN LEFT TO N11 TURN RIGHT TO P486 VIA OSIZWENI TO UTRECHT TURN RIGHT TO UTRECHT ROAD INTERSECTION ENTER P41(R34), TURN LEFT AT BLOOD RIVER INTERSECTION INTO P34-3(R33), VIA STILLWATER BP GARAGE, TURNRIGHT AT CROSS ROAD BEFORE VRYHEID INTO P523 (R33) VIA BHEKUZULU TOWNSHIP INTO P46(R69),VIA LOUWSBURG,TURN LEFT AT ROASD INTERSECTION INTO P52-3 (R66),VIA MAGUDU,TURN LEFT TO N2 INTO PONGOLA TAXI RANK NEWCASTLE TO JOHANNESBURG FROM NEWCASTLE TAXI RANK, JOIN VOORTREKKER STREET, LEFT TO KIRKLAND STREET, TURN LEFT TO ALLEN STREET, TURN LEFT TO N11 TO R23 UNTIL PIENAAR 12.11 STREET, TURN LEFT TO ALLEN STREET, TURN LEFTTO N11 TO R23 UNTIL PIENAAR STREET IN VOLKRUST TURN LEFT INTO R23 PASS GREYLINGSTRAD BALFOUR TURN RIGHT INTO N3 TURN INTO M2, OFF TO HARROW, INTO ANDERSON, TURN RIGHT TO RISSIK STREET, TURN RIGHT TO DEVILLIERS, TURN LEFT INTO WANDERERS, INTO PARK CITY RANK. RETURN JOUNEY, DEPART FROM ARK CITY RANK, DEVILLIERS STREET, TURN LEFT HARRISON STREET, TURN RIGHT INTO COMMISSIONER STREET, TURN LEFT INTO SIMMOND STREET, INTO M2 EAST INTO N3 AND THEN CONTINUE WITH SAME ROUTE. 12.12 NEWCASTLE TO VRYHEID SIZWE TAXI RANK IN NEWCASTLE TO JOIN VOORTRKKER STREET TURN LEFT INTO MARRCHISON STREET, RIGHT INTO ALLEN STREET CONTINUE WITH N11, TURN RIGHT P483 ROAD TURN RIGHT TO R34 ROAD TURN LEFT AT BLLOD RIVER TO R34 ROAD INTO VRYHEID JOIN KERK STREET UP TO VRYHEID STATION TAXI RANK AND RETURN OVER THE SAME ROUTE. RESTRICTION: PASSENGER TO BE PICKED AND DROPPED OF AT BLOOD RIVER ONLY NEWCASTLE TO PAULPIETERSBURG FROM NEWCASTLE TAXI RANK JOIN VOORTREKKER STREET 12.13 TURN LEFT INTO MARCHISON STREET RIGHT INTO ALLEN STREET,TURN LEFT INTO N11 TURN RIGHT TO JOIN P483 TURN RIGHT R34 TURN LEFT AT BLOOD RIVER TO R34 TOWARDS STILL WATER,FROM STILL WATER TURN LEFT INTO PAULPIETERSBURG TAXI RANK,RETURN OVER SAME ROUTE.



GAZETTE

LGKZNG12-2018-JUL

Transport **Province of KwaZulu-Natal**

REGION: ALL

12.14 OSIZWENI TO UTRECHT & RETURN (A) FROM OSIZWENI SECTION C,D&E VIA TOP RANK TOWARDS EMPOMPINI JOIN P483 ROAD VIA KUBEKA STAND ESHLAHLENI JACKALASPAN, DICKS TURN OFF MNDOZO SCHOOL KHUMALO STAND, ESITESHINI, RAUTMANS DAIRY STOP, ZIMBUTHU AREA STOP KWACELE STOP VIA EITHER WHITE CITY EMADALENI TO UTRECHT TAXI RANK. RETURN AS SAME AS FORWARD ROUTE RESTRICTION: NO RESTRICTION TO AND FROM(B) FROM OSIZWENI SECTION VIA MAKHANYA, EMA FOUR P483 ROAD VIA ENYONINI STOP, EMASANGWÉNI STOP DICKS BUS STOP, ZIMBUTB AREA VIA EITHER WHITE CITY OR EMADELENI UNTIL UTRECHT TAXI RANK.RETURN: SAME AS FORWARD ROUTE. RESTRICTION: NO RESTRICTION TO AND FROM.(C) FROM OSIZWENI C, D &E VIA TOP RANK, EMATHANGINI, EMAROMENI ESITOLO ESIBOMVU XOLANI TOWARDS EMPOMPINI VIA P483 ROAD TO DICK TURN OFF MNDOZO BUS STOP TO MADELENI UNTIL UTRECHT TAXI RANK. RETURN: SAME AS FORWARD ROUTE.RESTRICTION: NO RESTRICTION TO AND FROM.(D)FROM OSIZWENI SECTION C,D & VIA KHUZANI,MANZANA & JOIN MAIN ROAD TO P483 DICKS TURN OFF MNDOZO BUS STOP ZIMBUTHU AREA, KWACELE STOP VIA WHITE CITY OR EMADELENI UNTIL UTRECHT TAXI RANK. RETURN:SAME AS INWARD ROUTE.RESTRICTION: NORESTRICTION TO AND FROM. NEWCASTLE - PIET RETIEFFROM NEWCASTLE TAXI RANK, INTO TERMINUS STREET, TURN RIGHT TO 12.15 VOORTRKKER STREET, TURN LEFT TO KIRKLAND STREET, TURN LEFT TO ALLEN STREET, TURN LEFT TO N11, PASS CHARLESTORM, INTO LANGSNEK STREET AT VOLKRUST, TURN RIGHT AT DE KOCK STREET INTO R543, PASS VUKUZAKHE TOWNSHIP INTO VAN REBECK STREET AT WAKKERSTROOM, TURN LEFT TO KRUGER STREET INTO R543, PASS DURKERS DORP (MAPOLA) INTO KERK STREET AT PIET RETIEF, TURN RIGHT TO ZUIDEND STREET, TURN LEFT INTO WESTEND STREET, INTO PIET RETIEF TAXI RANK. 12.16 NEWCASTLE - DURBANFROM NEWCASTLE TAXI RANK VOORTREKKER STREET TURN TO KIRKLAND STREET, TURN TO ALLEN STREET TURN TO N11, BYPASS LADYSMITH, ESTCOURT, MOOIRIVER, PIETERMARITZBURG DROP PASSENGER AT PINETOWN. SIZWE TAXI RANK NEWCASTLE INTO VOORTREKKER STREET, TURN LEFT INTO KIRKLAND STREET 12.17 LEFT INTO ALLEN STREET INTO N11 R23 VOLKRUS UNTIL PIENAAR STREET, THEN LEFT INTO R23 AGAIN PASSING GREYLINGSTAD, TURN RIGHT INTO R51 PASSING BALFOUR NIGEL UP TO SPRINGS INTO SECOND STREET THEN TO LONG DISTANCE TAXI AT MODEL TRANSFER CENTRE AND RETURN ON THE SAME ROUTE.NO PICKING UP EN ROUTE ON FORWARD JOURNEY NO PICKING UP OR DROPPING OFF EN ROUTE ON RETURN JOURNEY. FROM OSIZWENI TAXI RANK TO POINT WITHIN THE PROVINCE OF KZN ONLY. NO PICKING UP OR 12.18 SETTING DOWN OF PASSENGERS EN ROUTE. TO LADYSMITH FROM NEWCASTLE TAXI RANK INTO VOORTREKKER STREET, TURN ALLEN STREET TO 12.19 N11, TO LADYSMITH TAXI RANK AND RETURN WITH PASSENGER VIA SAME ROUTE. NO PICKING UP EN ROUTE ON FORWARD JOURNEY, NO PICKING UP OR DROPING OFF EN ROUTE ON RETURN JOURNEY. TO PIETERMARITZBURG FROM NEWCASTLE TAXI INTO VOORTREKKER STREET TURN KIRKLAND 12.20 STREET.TURN ALLEN STREET TAKE N11 BYPASS LADYSMITH.ESTCOURT TO N3 BYPASS MOOIRIVER, HOWICK TO PITERMARITZBURG AND RETURN WITH PASSENGERS VIA SAME ROUTE.NO PICKING UP EN ROUTE ON FORWARD, JOURNEY, NO PICKING UP OR DROPPING OFF EN ROUTE ON RETURN JOURNEY. CHARTER SERVICE FROM SIZWE TAXI RANK TO POINT WITHIN THE PROVINCE OF KZN ONLY. NO 12.21 PICKING UP OR SETTING DOWN OF PASSENGERS EN ROUTE. 12.22 NEWCASTLE TO ULUNDI FROM NEWCASTLE TAXI RANK JOIN VOORTREKKER STREET, TURN LEFT INTO MARCHISON STREET RIGHT INTO ALLEN STREET TURN LEFT INTO N11 TURN RIGHT TO JOIN P483 TURN RIGHT R34 TURN LEFT AT BLOOD RIVER TO R34 TOWARDS STILL WATER CONTINUE TOWARDS VRYHEID AND TURN RIGHT TO JOIN MEMOTH ROAD UNTIL INTO ULUNDI TURN OFF PROCEED UNTIL ULUNDI TAXI RANK AND RETURN ALONG THE SAME ROUTE. TO DUNDEE FROM NEWCASTLE TAXI RANK INTO VOORTREKKER SRTEET, TURN TO ALLEN STREET TO 12.23 N11, BYPASS DANHAUSER TO DUNDEE TAXI RANK AND RETURN. NO PICKING UP EN ROUTE ON FORWARD JOURNEY, NO PICKING UP OR DROPPING OFF EN ROUTE ON RETURN JOURNEY. 12.24 UMZIMKHULU TO SEKALANI. FROM UMZIMKHULU TAXI RANK TURN RIGHT JOIN P416 (R56) PROCEED AND PASS CLYDESDALE PROCEED AND PASS ETEMBI AND PASS IBISI PROCEED AND PASS RIETVLEI PROCEED AND PASS MAGLELA (MABER) PROCEED AND PASS INGELI FOREST MOTEL PROCEED AND TURN RIOGHT JOIN P750 PROCEED LANGEWANGHT OFFICES PROCEED AND PASS KWAFILE LOCATION PROCEED AND PASS REEDSDALE LOCATION PROCEED AND PASS KWAMADLATHU FARM PROCEED AND PASS NCAMBLE LOCATION TO UMZIMKHULU SEKALANI TAXI RANK (ON THE RIGHT) AND RETURN ON THE SAME ROUTE.NB.THERE ARE PICK UPS AND DROPOFFS ALONG THE WAY.



Department: Transport **Province of KwaZulu-Natal**

GAZETTE

LGKZNG12-2018-JUL

REGION: ALL

 12.25 TUGELA FERRY TO JOHANNESBURG: FROM APPROVED RANK IN TUGELA FERRY PASS POMEROY, DUNDEE PASS NEW CASTLE PASS VOLKSRUST, STANDERTON PASS BALFOUR INTO HEIDELBURG INTO N3 PROCEED TO JOHANNESBURG TAXI RANK OFFLOAD, LOAD AND RETURN ALONG THE FORWARD ROUTE IN RESERVE.
 12.26 LADYSMITH TO JOHANNESBURG: FROM LADYSMITH, ALEXANDRA STREET, VIA FORBES STREET, QUEEN STREET, LYELL STREET, KING STREET, PORT STREET, R103 TO N3, VIA HARRISMITH, WARDEN, VILLIERS, HEIDELBERG, DROP AT VOSLOORUS TO JOHANNESBURG, VIA M2 WEST TO HARROW ROAD, COMMISSIONER STREET, RISSIK STREET TO PARK CITY WHERE DROP AND RETURNED TO THE SAME ROUTE BACK TO LADYSMITH.

		transport Department: Transport Province of KwaZulu-Natal		GAZETTE LGKZNG12-2018-JUL REGION: ALL	
1)		Number: APP0100925	2)	Gazette Number: LGKZNG12-2018-JUL	
3)	Applicant: S ID NO. 57022 Association: ASSOCIATIC	35711088 GLUCKSTADT TAXI OWNERS	4)	Applicant Address: P.O BOX 1301 VRYHEID 3100	
5)	Existing Lice ID NO. 52043	ence Holder: MG SIBISI 000672089	6)	Existing Licence Holder Address: P.O BOX 1301 VRYHEID 3100	
7)	Type of appl	ication: NORMAL TRANSFER	8)	Operating Licence Number: LGKZN0803000910	
9)	Vehicle Type	: MINIBUS	10)	1 X 15 (SEATED) + 0 (STANDING)	
11)	Region: ZUL	ULAND			
12.1	NHLOPHENI START POINT FROM ENHLOPHENI AREA ALONG UNNAMED ROAD PASSING EDIPHINI, KWAMLAMBO, ZWELISHA AND WITPOS AND RETURN TO ENHLOPHENI ROAD, GO STRAIGHT TO JOIN R34 TO TURN LEFT AND GO STRAIGHT PASS WHITE MFOLOZI GARAGE, AND PROCEED TO GLUCKSTADT AND ALIGHT ONLY, AND AT LENJANE AND PROCEED STRAIGHT TO JOIN EAST STREET AND CHURCH STREET, TURN RIGHT GO 1/4 KM, TURN LEFT TO PLAZA TAXI RANK AND RETURN WITH THE SAME ROAD TO NHLOPHENI.				
12.2	AND TUR		AND SHOE	AND PROCEED TO GLUCKSTADT TO JOIN R34 BA, ENTER EAST STREET TURN RIGHT 1/4KM, E ROAD TO SWART MFOLOZI.	
12.3	RIGHT IN JOIN EAS	TO P220 ROAD, TO MSAGWENI STORE	, TURN LE	DAD PASS SWART MFOLOZI STORE, TURN EFT TO JOIN R34, PASS LENJANE STORE, TO TO PLAZA TAXI RANK AND RETURN WITH THE	
12.4	AND JOIN		JANE AND	VART MFOLOZI TO JOIN P219 TO GLUCKSTADT O SHOBA TO JOIN EAST STREET TURN RIGHT RN WITH THE SAME ROAD TO DUVEL.	
12.5	P244/1, T PASS WH	URN RIGHT PASS TWASANA HOSPITAL	., NHLAZA Г, LENJAN	NA, M'SHAYAZATE, EHKABATINI, JOIN P704 TO ATSHE STORE, TO JOIN R34 AND TURN RIGHT IE TO JOIN EAST STREET TURN RIGHT 1/4KM, E SAME ROAD TO OGEDLENI.	
12.6	TURN RIC	GHT TO PASS THWASANA HOSPITAL, N GHT PASS WHITE UMFOLOZI GARAGE, STREET TURN RIGHT 1/4KM, TURN LEI	HLAZATS GLUCKST	AIGHT TO P704 AND PROCEED TO P244/1, SHE STORE AND PROCEED TO JOIN R34 AND FADT, LENJANE TO JOIN EAST STREET TO AZA TAXI RANK AND RETURN WITH THE SAME	
12.7	ALONG D	304, D37, D42, P14-4 TO D34-3 TO JOIN	EAST STI	AMED ROAD TO JOIN A3466 AND PROCEED REET AND JOIN CHURCH STREET, TURN FURN WITH THE SAME ROAD TO GWEBU.	
12.8		R SERVICE FROM GLUCKSTADT TO PO NG UP OR SETTING DOWN OF PASSEN			

		transport Department: Transport Province of KwaZulu-Natal		GAZETTE LGKZNG12-2018-JUL REGION: ALL
1)	Application I	lumber: APP0100937	2)	Gazette Number: LGKZNG12-2018-JUL
3)	Applicant: SI ID NO. 79072 Association:		4)	Applicant Address: F1642 NTUZUMA T/SHIP KWAMASHU 4360
5)	Existing Lice ID NO. NOT A	nce Holder: NOT APPLICABLE APPLICABLE	6)	Existing Licence Holder Address: NOT APPLICABLE
7)	Type of appli	cation: NEW OPERATING LICENCE	8)	Operating Licence Number: NOTAVAILABLE
9)	Vehicle Type	: MINIBUS	10)	1 X 15 (SEATED) + 0 (STANDING)
11)	Region: GRE	ATER NORTH		
12.1	PICKING ROAD, RI UMHLANG ROAD, LE ROAD INT WESTVIE LEFT INTO RETURN RIGHT IN UMGENI F INTO LEC DARTNEL FROM RA UMGENI F	JP PASSENGERS, LEFT KARA ROAD, LE GHT INTO AVOCA ROAD, LEFT POMMER GA ROAD, INTO COROBRIC ROAD, INTO FT INTO TYNE AVENUE, INTO BAILEY R O ARDROSSAN ROAD, RIGHT INTO TWI W ROAD, LEFT INTO ALLENBY ROAD, IN O PARKINGTON GROVE, LEFT INTO PAR COLUMBIA, RIGHT INTO PARK STATION TO TWEED ROAD, RIGHT INTO ARDROS ROAD, INTO SOLDIERS WAY, RIGHT INTO POLD STREET, RIGHT INTO WARWICK A L CRESCENT, RIGHT INTO GREY STREE NK 114 ON GREY STREET, LEFT INTO LO	EFT INTO RN LANE, D UMHLAI OAD, RIC EED TOA ITO CELT ROAD, II ROAD, II AN ROAI O QUEEN AVENUE ET TO AN ORNE ST	

		transport Department: Transport Province of KwaZulu-Natal		GAZETTE LGKZNG12-2018-JUL REGION: ALL				
1)	Application N	Application Number: APP0100939		Gazette Number: LGKZNG12-2018-JUL				
3)	Applicant: TP SIBIYA ID NO. 6011155626089 Association: EFFINGHAM TAXI ASSOCIATION			Applicant Address: 164 JOHN DORY DRIVE NEWLANDS EAST KWAZULU-NATAL 4037				
5)	Existing Licence Holder: NOT APPLICABLE ID NO. NOT APPLICABLE			Existing Licence Holder Address: NOT APPLICABLE				
7)	Type of appli	cation: NEW OPERATING LICENCE	8)	Operating Licence Number: NOTAVAILABLE				
9)	Vehicle Type	: MINIBUS	10)	1 X 14 (SEATED) + 0 (STANDING)				
11)	Region: GREATER NORTH							
12.1	PICKING U ROAD, RIG ROAD, LE ROAD, LE ROAD INT WESTVIE' LEFT INTO RETURN O RIGHT INT UMGENI F INTO LEO DARTNEL	JP PASSENGERS, LEFT KARA ROAD, LE GHT INTO AVOCA ROAD, LEFT POMMER GA ROAD, INTO COROBRIC ROAD, INTO FT INTO TYNE AVENUE, INTO BAILEY R O ARDROSSAN ROAD, RIGHT INTO TWE W ROAD, LEFT INTO ALLENBY ROAD, IN O PARKINGTON GROVE, LEFT INTO PAR COLUMBIA, RIGHT INTO PARK STATION TO TWEED ROAD, RIGHT INTO ARDROS ROAD, INTO SOLDIERS WAY, RIGHT INTO POLD STREET, RIGHT INTO WARWICK A L CRESCENT, RIGHT INTO GREY STREE	EFT INTC RN LANE O UMHLA OAD, RIG EED TOA ITO CEL ^T RK STATI ROAD, I AN ROA O QUEEI AVENUE ET TO AN					

FROM RANK 114 ON GREY STREET, LEFT INTO LORNE STREET, LEFT INTO ALBERT STREET, INTO UMGENI ROAD, INTO NORTH COAST ROAD, LEFT INTO EFFINGHAM ROAD, AND PROCEED AS PER FORWARD ROUTE ABOVE.

			transport Department: Transport Province of KwaZulu-Natal			GAZETTE LGKZNG12-2018-JUL REGION: ALL			
1)	Ар	plication Number: APP0100943		2)	Gazette Number: LG	KZNG12-2018-JUL			
3)	ID	oplicant: STI NGUBANE NO. 8507166079083 ssociation: GLENWOOD TAXI ASSOCIATION		4)	Applicant Address: 2 BURGUNDY PLACE GLENWOOD 3201				
5)	Existing Licence Holder: BS GOGE ID NO. 5801165926086		6)	Existing Licence Holder Address: LOT 508 TAMBOVILLE PIETERMARITZBURG KWA-ZULU NATAL 3200					
7)	Type of application: NORMAL TRANSFER		8)	Operating Licence N LGKZN0403001890	umber:				
9)	Ve	Vehicle Type: MINIBUS		10)	1 X 15 (SEATED) + 0	(STANDING)			
11)	Re	Region: UMGUNGUNDLOVU							
12.1		TAMBOVILLE TERMINUS TO FREEDOM SQUARE TERMINUS NO.2 PMB.							
		INWARD ROUTE.							
		FROM TAMBOVILLE TERMINUS INTO GL11-18,G11-19, INTO GL11-41,G11-35, INTO GL11-39 INTO GL1-31 ONTO BISHOPSTOWE ROAD INTO MANNING AVENUE RIGHT INTO EAST STREET, LEFT INTO CHURCH STREET, TO FREEDOM SQUARE TERMINAS NO.2.							
		OUTWARD ROUTE.							
		FROM FREEWAY SQUARE TERMINUS NO.2 INTO OLD MARKET STREET LEFT INTO LONG MARKET STREET, LEFT INTO MURPHY STREET, RIGHT INTO CHURCH STREET, RIGHT INTO EAST STREET, LEFT INTO MANNING AVENUE INTO BISHOPSTOWE ROAD, INTO GL 11-31,GL11-35,GL11-41,GL11-31,GL11-19, TO TAMBOVILLE TERMINUS AT GL11-18							
12.2	2	GLENWOOD TERMINUS - LES VAN WYK TO FREEDOM SQUARE NO.2 PMB.							
		INWARD ROUTE.							
		FROM GLENWOOD TERMINUS ON LES VAN WYK INTO BISHOPSTOWE ROAD INTO MANNING AVENUE RIGHT INTO EAST STREET, LEFT INTO CHURCH STREET, TO FREEDOM SQUARE TERMINUS NO.2.							
		OUTWARD ROUTE.							
		FROM FREEDOM SQUARE TERMINUS NO.2 INTO OLD MARKET STREET LEFT INTO LONG MARKET STREET, LEFT INTO MURPHY STREET, RIGHT INTO CHURCH STREET, RIGHT INTO EAST STREET, LEF INTO MANNING AVENUE INTO BISHOPSTOWE ROAD TO TERMINUS AT LES VAN WYK, GLENWOOD.							

			transport Department: Transport Province of KwaZulu-Natal		GAZETTE LGKZNG12-2018-JUL REGION: ALL
1)	-	-	Number: APP0100945	2)	Gazette Number: LGKZNG12-2018-JUL
3)	ID	NO. 85071	FI NGUBANE 66079083 GLENWOOD TAXI ASSOCIATION	4)	Applicant Address: LOT 508 PMBURG 3201
5)		isting Lice NO. 58011	nce Holder: BS GOGE 65926086	6)	Existing Licence Holder Address: LOT 508 TAMBOVILLE PIETERMARITZBURG KWA-ZULU NATAL 3200
7)	Ту	pe of appli	cation: NORMAL TRANSFER	8)	Operating Licence Number: LGKZN0403000143
9)	Ve	hicle Type	: MINIBUS	10)	1 X 13 (SEATED) + 0 (STANDING)
11)	Re	gion: UMG	SUNGUNDLOVU		
12.1		TAMBOVII	LLE TERMINUS TO FREEDOM SQUARE TE	RMIN	US NO.2 PMB.
		INWARD	ROUTE.		
		ONTO BIS	MBOVILLE TERMINUS INTO GL11-18,G11- HOPSTOWE ROAD INTO MANNING AVEN TO FREEDOM SQUARE TERMINAS NO.2.	i9, int Je ric	O GL11-41,G11-35, INTO GL11-39 INTO GL1-31 GHT INTO EAST STREET, LEFT INTO CHURCH
		OUTWARI	D ROUTE.		
		STREET, I	LEFT INTO MURPHY STREET, RIGHT INTO	CHUF	RKET STREET LEFT INTO LONG MARKET RCH STREET, RIGHT INTO EAST STREET, LEFT O GL 11-31,GL11-35,GL11-41,GL11-31,GL11-19,
12.2	2	GLENWO	OD TERMINUS - LES VAN WYK TO FREED	OM SC	QUARE NO.2 PMB.
		INWARD F	ROUTE.		
	FROM GLENWOOD TERMINUS ON LES VAN WYK INTO BISHOPSTOWE ROAD INTO MANNING AVENUE RIGHT INTO EAST STREET, LEFT INTO CHURCH STREET, TO FREEDOM SQUARE TERMINUS NO.2.				
		OUTWARI	D ROUTE.		
	FROM FREEDOM SQUARE TERMINUS NO.2 INTO OLD MARKET STREET LEFT INTO LONG MARKET STREET, LEFT INTO MURPHY STREET, RIGHT INTO CHURCH STREET, RIGHT INTO EAST STREET, LEFT INTO MANNING AVENUE INTO BISHOPSTOWE ROAD TO TERMINUS AT LES VAN WYK, GLENWOOD.				

-

			transport Department: Transport Province of KwaZulu-Natal		GAZETTE LGKZNG12-2018-JUL REGION: ALL
1)	Ар	plication N	lumber: APP0100979	2)	Gazette Number: LGKZNG12-2018-JUL
3)	ĪD	plicant: SL NO. 54081 sociation:		4)	Applicant Address: P O BOX 312 EZAKHENI LADYSMITH KWAZULU-NATAL 3381
5)			nce Holder: NOT APPLICABLE APPLICABLE	6)	Existing Licence Holder Address: NOT APPLICABLE
7)		pe of appli PACITY AI	cation: INCREASE IN CARRYING ND COV	8)	Operating Licence Number: LKNKZN019757
9)	Ve	hicle Type	: MIDIBUS	10)	1 X 22 (SEATED) + 0 (STANDING)
11)	Re	gion: UTH	UKELA		
12.1	 28.UMBULWANE TO LADYSMITH / LYELL STREET TAXI RANK Inbound From Tsakane Taxi Rank Community Hall, turn right into Tsakane Road turn right into Madiba Road into Cemetry Road, turn left into Illing Road, offload and load and turn into Alfred Street, turn left into Crawshaw Road and turn into Lyll Street Taxi Rank. Alternatively, from Alfred Street turn left into Murchison Street, turn left into King Street turn into Lyell Street Taxi Rank. Outbound From Tsakane Taxi Rank Community Hall, turn left into Tsakane Road, turn left into Pieters, turn left into Western gate Industrial Area in Pieters, turn left ito Blue Street, turn right into Pieters Taxi Rank. Alternatively, from Pieters Road turn left into P333 Road, turn right into Pieters Indistrial Areas in Pieters, turn left into Blue Street, turn left into Pieters, turn left into Blue Street, turn left into Pieters, turn left into Blue Street, turn left into Pieters, turn left into Blue Street, turn left into Pieters, turn left into Blue Street, turn left into Pieters, turn left into Blue Street, turn left into Pieters, turn left into Blue Street, turn left into Pieters, turn left into Blue Street, turn left into Pieters, turn left into Blue Street, turn left into Pieters, turn left into Blue Street, turn left into Pieters, turn left into Blue Street, turn left into Pieters, turn left into Blue Street, turn left into Pieters, turn left into Blue Street, turn left into Pieters, turn left into Blue Street, turn left into Pieters, turn left into Blue Street, turn left into Pieters, turn left into Blue Street, turn left into Pieters, turn left into Blue Street, turn left into Pieters Taxi Rank. 				



12.2

transport

Department: Transport **Province of KwaZulu-Natal** GAZETTE LGKZNG12-2018-JUL REGION: ALL

CONDITIONS/RESTRICTIONS

1. Passengers may be picked up and/or set down only at designated Taxi Rank or Taxi Stop, which shall exclude Bus Stops.

2. On the inbound trip to Durban, Newcastle, Dundee, Colenso, Greytown no passengers may be picked up enroute from leaving the magisterial of Klipriver until reaching the destination rank.

3. On the return trip to KKlipriver, no passengers may be set down until reaching the Magisterial District of Klipriver.

4. Entry or ranking on private property is not permitted without permission of the Landlord, a copy of which must be supplied to the Board before issue operating licence.

5. Without having entered into an agreement with other operators on a common route, as contemplated by section 88 (2) (B) of Act 22 of 2000, the picking up or setting down of passengers on such route is not permitted. A copy of such agreement must be supplied to the Board.

6. At ranks, whether on -street or off-street, only the taxis that can be accommodated in the demarcated area may occupy the rank, excess vehicles must hold elsewhere at designated holding areas.

7. Rank permits or letters of authority must be produced in respect of all ranks in municipal arrears, in particular major towns and cities.

8. The allocation of any route or portion of a route is subject to the condition that it has been approved and allocated in good faith and that such route will be invalid should it transpire that the route or portion thereof will, or has caused conflict due to it having been approved based on incorrect or false information supplied to the Board or as a result of an error. In such instance the operating licence must be returned to the Board for correction.

9. The vehicle must be covered by motor vehicle insurance as well as personal liability insurance.

		transport Department: Transport Province of KwaZulu-Natal		GAZETTE LGKZNG12-2018-JUL REGION: ALL
1)	Application N	lumber: APP0100981	2)	Gazette Number: LGKZNG12-2018-JUL
3)	Applicant: JA ID NO. 58050 Association:		4)	Applicant Address: P.O. BOX 1811 NEWCASTLE KWA-ZULU NATAL 2940
5)	Existing Lice ID NO. NOT A	nce Holder: NOT APPLICABLE PPLICABLE	6)	Existing Licence Holder Address: NOT APPLICABLE
7)	Type of appli	cation: NEW OPERATING LICENCE	8)	Operating Licence Number: LKNKZN0122068
9)	Vehicle Type	MINIBUS	10)	1 X 15 (SEATED) + 0 (STANDING)
11)	Region: AMA	JUBA		
	 (a) Turn let turn left proceed Centre, intersect left to (F (b) Turn rig Rank,pm to Police Ward Si turn righ (R34)Ne (c) Procee Top Rar till Egag Makhas Area and To Newcas (a) Procee Road till right to I kirkland Newcas (b) Procee Road till proceed Ladysm Murchist to Newc 	ection C Osizweni (Bob's Shopping Completed on C Osizweni (Bob's Shopping Complex on the inter- to Komi, proceed and turn right to Makha till intersection and turn right Five Star Sho turn left to Xolani High School Road, proce- tion and turn right to Empompini Centre the (34) Newcastle Road. The Long Homes Area, proceed and turn occeed until Valley Cafe intersection and turn beced until Valley Cafe intersection turn x, Zamazama, proceed till Makhasana inter t,proceed and turn left to Empompini, turn wcastle Road. d to Osizweni High School turn left and turn k, proceed till Valley Cafe intersection, pro- asini General Dealer, Phumla Mqashi Gen- ana General Dealer, Phumla Mqashi Gen- ana General Dealer proceed and turn left to d turn left to (R34)Newcastle Road. stle. d from Mathukusa Intersection with (R34) N N11 (National Road)turn to left to N11 the Ladysmith Road, Allen Street and turn left to Street turn right to Voortrekker and to to the terminus and return. d from Mathukusa Intersection with (R34) N Intersection turn right to N11 (national Road) till the left off-ramp to Albert Wessel Drive to the third intersection and turn right to or Kirkland Street turn right to Voortrekk astle Terminus and return along the reserv	ersection nya Road opping ed till en turn left to To ra right left to rsection a left to rsection a left to oceed eral Deale o Empom Newcastle n turn to Newcastle ad) and and er Road re route to	d, p and er, ppini e

		transport Department: Transport Province of KwaZulu-Natal		GAZETTE LGKZNG12-2018-JUL REGION: ALL
12.2	CONDITIC STARTING NEWCAS From Term intersectio Street, turn intersectio second int	G POINT TLE TERMINUS ninus turn left to Voortrekker Road on and turn right to Drakensberg R n left to Aqua-Marine Street and tu n turn to Victoria Road, proceed ti tersection turn right to Voortrekker	UTES D AND OFF-LOADED ANYWHERE and turn left to Allen Street, proceed bad, proceed and turn left to Tugela irm right to Amethys Street turn right Il Hardwick Street intersection and t Street, proceed till Newcastle Term	ed until Drakensberg Road a Drive and turn right to Von Eck t to Drakensberg Road, on the curn right to Murchison on the
12.3	STARTING From Top Continue a Store and Blackbank	Rank to move between Osizweni and move between Mafahlawane a proceed till you cross Mbabane R	and Lekkerwater Area till you cross and (42) or Inverness Area. Proceed iver near Spookmill Farm and proce ary School and Kilkeel Primary Scho	d till Skraam area near Ramlan eed till Springboklaagte, proceed till
12.4	turn righ Road til right to turn left and turr Albert V Street a intersec Road an Harding turn righ and turr Newcas (b)(i)Proce Road t right to Kirklar Newcas (ii)Proce Road and p and p and p Ladys	VCASTLE. tien, Teku, Nine miles till Mathukus to Newcastle Industrial, proceed I Albert Wessel Drive on the third Diesel Street and turn right to Gut to Stephenson Street, proceed an Vessel Drive intersection, then turn and turn right to Industria Street, pro- tion near cemetery and turn left to not turn right to Hardwick Street turn of turn right to Hardwick Street on sen to Allen Street and turn left to Kin night to Voortrekker Road and pro- steed from Mathukusa Intersection v till N11 (National Road) turn left to b Ladysmith Road, Allen Street an d Street turn right to Voortrekker I astle Terminus and return. ed from Mathukusa intersection w till intersection turn right to N11 (N roceed till the left off-ramp to Albe roceed to the third intersection and smith Road, Allen Street and turn I hison or Kirkland Street, turn right to Newcastle terminus and return.	with Asiphephe ntersection turn enberg Road and intersection d turn right to right to Faraday occed till Van Der Bijl n left to either cond intersection rkland Street occed till eni. vith (R34) Newcastle N11 then turn d turn left to Road and to tith (R34) Newcastle lational Road) rt Wessel Drive d turn right to eft to either to Voortrekker	
12.5	From Sizw continue a Vryheid co TIME TAB TARIFF RESTRIC	TLE TO VRYHEID ve Taxi Rank in Newcastle join Vo long Ladysmith Road,left into R23 ontinue along Kerk Street to the St BLE :AS AND WHEN REQUIRED :AS PER AGREEMENT	AND VRYHEID NO PERSONS WIL	34 left at Blood River to R34 into rn over the same route.

		transport Department: Transport Province of KwaZulu-Natal	GAZETTE LGKZNG12-2018-JUL REGION: ALL
12.6		ED ROUTES II TAXI ASSOCIATION	
	ROUTE 1 (A) OSIZ	WENI TAXI ASSOCIATION ROUTES TO NEWCASTLE	
	STARTIN	G POINTS	
	1. From S	Section C Osizweni (Bob's Shopping Complex).	
	ROUTES		
	Makhanya School Rc (b) Turn ri turn right t intersectic (c) Proceed proceed ti turn left to	eft to Khuzani Shopping Complex on the intersection turn left to Msomi, Proc a Road, proceed till intersection and turn right to Five Star Shopping Centre, bad, proceed till intersection and turn right to Empompini Centre then turn le ght to Long Homes Area, proceed and turn left to Top Rank, proceed until V to Police Station Road and on the intersection turn left to Ward Six, Zamaza on and turn right, proceed and turn left to Empompini, turn left to (R34) Newo ed to Osizweni High School turn left and turn right to Top Rank, proceed till V Il Egagasini General Dealer, Phumla Mqashi General Dealer, Makhasana G Empompini Area and turn left to (R34) Newcastle Road.	turn left to Xolani High ft to (R34) Newcastle Road. /alley Café intersection and ma, proceed till Makhasana castle Road. /alley Café intersection,
	To Newo	astle.	
	then turn i	ed from Mathukusa Intersection with (R34) Newcastle Road till N11 (Nation ight to Ladysmith Road, Allen Street and turn left to Kirkland Street turn rig stle Terminus and return.	
	Road) and to Ladysm	d from Mathukusa intersection with (R34) Newcastle Road till intersection tu d proceed till the left off-ramp to Albert Wessel Drive and proceed to the third ith Road, Allen Street and turn left to either Murchison or Kirkland Street, tu stle Terminus and return along the reverse route to Osizweni.	d intersection and turn right
	CONDITIO	DNS: NO PICKING UP OR DROPPING OFF ON THE R34 AND N11	



Department: Transport **Province of KwaZulu-Natal** GAZETTE LGKZNG12-2018-JUL REGION: ALL

12.7 |ROUTE 2

(A) LONG DISTANCE NEWCASTLE TO BENONI AND BACK

STARTING POINT

NEWCASTLE TERMINUS

From Terminus turn left to Voortrekker Street and turn left to Kirkland Street and turn left to Allen Street. Proceed till off-ramp and turn left to N11 (National Road) to Volksrust (No picking up or dropping off in Volkrust). From N11 proceed till Langsnek Street, Volksrust. Proceed till Joubert Street and turn left to Dan Pienaar Street and turn right to R23 to Standerton (No picking up or dropping off in Standerton). Proceed till Botha Street, Standerton. Proceed till Handel Street and proceed till Lombard Street and turn left to R23 to Heidelberg (No picking up or dropping off in Heidelberg), R42 past Nigel, R51 to Springs, proceed and turn left to N17 and turn left to R29 to Springs and turn left to Ermelo Road. Proceed till Second Avenue turn right to Springs Taxi Rank (Drop off on forward journey only). From there turn right to First Street and turn right to Second Street and turn left to Fourth Avenue and proceed till R29. Proceed till R51 to Benoni and turn right to Paul Kruger and turn left to Main Reef Road and turn left to Wilsteard Avenue and turn left to Harpur Eve Street and turn right to Benoni Station Taxi Rank turn to Luton Road and turn right to Liverpool Road and turn left to Lancaster Road, turn right to Birmingham Road turn right to Lincoln Street turn left to Commissioner Street and turn left to Van Dyk Road. Turn right to Barry Marais Road and turn right to R23 to Heidelberg, return via same roads as forward journey via Heidelberg, Standerton, Volksrust

	transport Department: Transport Province of KwaZulu-Natal		GAZETTE LGKZNG12-2018-JUL REGION: ALL
1)	Application Number: APP0100758	2)	Gazette Number: LGKZNG12-2018-JUL
3)	Applicant: DR GUMEDE ID NO. 6312251376086 Association: NOT AVAILABLE	4)	Applicant Address: PO BOX 274 SBHAYI 3967
5)	Existing Licence Holder: NOT APPLICABLE ID NO. NOT APPLICABLE	6)	Existing Licence Holder Address: NOT APPLICABLE
7)	Type of application: NEW OPERATING LICENCE	8)	Operating Licence Number: NOTAVAILABLE
9)	Vehicle Type: OTHER	10)	1 X 0 (SEATED)
11)	Region: UMKHANYAKUDE		
12.1	FROM KWAGUMEDE RESIDENCE TO MSELENI H TURN LEFT TO R22, TO MADRAMIN, PICK UP, TU TO 22 TO KWAHEBRON PICK, ALSO PICK UP AT TO SCHOOLS ON SAME ROUTE.	JRN LEFT	TO JUSTICE SCHOOL PICK UP THEN RETURN

		transport Department: Transport Province of KwaZulu-Natal		GAZETTE LGKZNG12-2018-JUL REGION: ALL
1)	Application N	lumber: APP0100985	2)	Gazette Number: LGKZNG12-2018-JUL
3)	Applicant: DF ID NO. 63122 Association:		4)	Applicant Address: PO BOX 274 SBHAYI 3967
5)	Existing Lice ID NO. NOT A	nce Holder: NOT APPLICABLE PPLICABLE	6)	Existing Licence Holder Address: NOT APPLICABLE
7)	Type of appli	cation: NEW OPERATING LICENCE	8)	Operating Licence Number: NOTAVAILABLE
9)	Vehicle Type	: OTHER	10)	1 X 0 (SEATED)
11)	Region: UMK	HANYAKUDE		
12.1	TURN LEF TO 22 TO	T TO R22, TO MADRAMIN, PICK UP, TU	JRN LEFT	ROAD, TURN RIGHT THEN AT THE CROSS TO JUSTICE SCHOOL PICK UP THEN RETURN NDLA, TO MPHESHEYA PICK UP THEN RETURN

			transport Department: Transport Province of KwaZulu-Natal			GAZETTE LGKZNG12-2018-JUL REGION: ALL
1) 3)	Ap ID As	plicant: E2 NO. 64041	15397083 UMLAZI A B C AND W TAXI OW	/NERS	2) 4)	Gazette Number: LGKZNG12-2018-JUL Applicant Address: A731 UMLAI TOWNSHIP P. O. UMLAZI DURBAN KWA-ZULU NATAL 4031
5)	Exi ID	isting Lice NO. NOT A	nce Holder: NOT APPLICABLE PPLICABLE		6)	Existing Licence Holder Address: NOT APPLICABLE
7)	Тур	pe of appli	cation: NEW OPERATING LICE	NCE	8)	Operating Licence Number: LKNKZN0119869
9) 11)		hicle Type gion: NINC	: MINIBUS TAXI BIZMU 2		10)	1 X 9-16 (SEATED) + 0 (STANDING)
12.1		APPROVE UMLAZI A Route 1 1. FROM E ROAD, RI	ED ROUTES .B.C.D & W TAXI OWNERS ASS EMAWELENI TAXI RANK (ON RO	DAD 2003), A TO ROAD NO	D.304,	G ROAD 2003, RIGHT INTO BLESSING MABASO , RIGHT INTO VENIYENI, RIGHT INTO /AY.
12.2			TO ROAD NO.403 AND RETURN			IG ROAD 2003, LEFT INTO VENIYENI ROAD, LOMON MAHLANGU, LEFT INTO MANGOSUTHU
12.3		Route 3 3. TO DUF	RBAN : (1) FORWARD JOURNEY	(
		HIGHWAY RIGHT IN STREET, INTO PINE 3.2. TO EZ FROM EM MANGOS PROCEEL	, ALONG MANGOSUTHU HIGH TO HIMALAYAS ROAD, LEFT IN RIGHT INTO POINT ROAD, RIGI STREET, INTO RUSSELL STR MBUZINI : AWELWENI TAXI RANK ALONG JTHU HIGHWAY, LEFT INTO SI JTHU HIGHWAY, LEFT INTO SI	WAY, INTO R TO CHIEF AL HT INTO BAY EET, AND PF GANY OF THI RINCE MSHIY BUSISO MDA	102, I BERT TER COCE E ROI E ROI E ROI KANI	OUTES (1) OR (2) ABOVE TO MANGOSUTHU LEFT INTO HIMALAYAS ROAD OFF – RAMP, I LUTHULI FREEWAY (M4), RIGHT INTO WEST RACE, RIGHT INTO SHEPSTONE ROAD, LEFT ED TO THE RANK IN RUSSELL STREET. UTES (1) OR (2) ABOVE INTO AND ALONG HOSPITAL AND RETURN, TURNING RIGHT INTO E ROAD, INTO PRINCE MCWAYIZENI ROAD, MAWELWENI TAXI RANK ALONG THE SAME
			N JOURNEY: AN TO UMLAZI (A,B,C & W)			
		INTO MAF (M30) OFF	RKET ROAD, INTO CHIEF ALBE	RT LUTHULI I HIGHWAY, F	FREE RIGH1	SSELL STREET, LEFT INTO LEOPOLD STREET, WAY (M4), INTO MANGOSUTHU HIGHWAY I INTO SOLOMON MAHLANGU ROAD, AND E TO THE STARTING POINT.
		4.2. EZINN	IBUZINI TO UMLAZI (A, B, C & V	N)		
	FROM EZIMBUZINI TAXI RANK, RIGHT INTO PRINCE MCWAYIZENI ROAD, INTO SIBUSISO MADAKANE ROAD, LEFT INTO MANGOSUTHU HIGHWAY , RIGHT INTO SOLOMON MAHLANGU ROAD, LEFT INTO VENIYENI ROAD AND PROCEED ALONG ROUTES (1) OR (2) TO THE STARTING POINT.				SOLOMON MAHLANGU ROAD, LEFT INTO	
		CONDITIC	NS:			
			NGERS MAY BE PICKED UP AN IICH SHALL EXCLUDE BUS STO		OWN	ONLY AT DESIGNATED TAXI RANK OR TAXI



GAZETTE

REGION: ALL

LGKZNG12-2018-JUL

	2. ON THE INBOUND TRIP TO DURBAN, NO PASSENGERS MAY BE PICKED UP EN ROUTE FROM ENTERING (M4) CHIEF ALBERT LUTHULI FREEWAY UNTIL REACHING RUSSELL STREET TAXI RANK
	3. ON THE RETURN TRIP TO UMLAZI, NO PASSENGERS MAY BE SET DOWN UNTIL REACHING MANGOSUTHU HIGHWAY.
	4. ENTRY OR RANKING ON PRIVATE PROPERTY IS NOT PERMITTED WITHOUT WRITTEN PERMISSION OF THE LANDLORD, A COPY OF WHICH MUST BE SUPPLIED TO THE BOARD.
	5. WITHOUT HAVING ENTERED INTO AN AGREEMENT WITH OTHER OPERATORS ON A COMMON ROUTE, AS CONTEMPLATED BY SECTION 88(2)(B) OF ACT 22 OF 2000, THE PICKING UP OR SETTING DOWN OF PASSENGERS ON SUCH ROUTE IS NOT PERMITTED. A COPY OF SUCH AGREEMENT MUST BE SUPPLIED TO THE BOARD.
	6. AT RANKS, WHETHER ON – STREET OR OFF – STREET, ONLY THE TAXIS THAT CAN BE ACCOMODATED IN THE DEMARCATED AREA MAY OCCUPY THE RANK, EXCESS VEHICLES MUST HOLD ELSEWHERE AT DESIGNATED HOLDING AREAS.
	7. RANK PERMITS OR LETTERS OF AUTHORITY MUST BE PRODUCED IN RESPECT OF ALL RANKS IN MUNICIPAL AREAS, IN PARTICULAR MAJOR TOWNS AND CITIES AND IN PARTICULAR INTER- PROVINCIAL DESTINATIONS.
	8. THE ALLOCATION OF ANY ROUTE OR PORTION OF A ROUTE IS SUBJECT TO THE CONDITION THAT IT HAS BEEN APPROVED AND ALLOCATED IN GOOD FAITH AND THAT SUCH ROUTE WILL BE INVALID SHOULD IT TRANSPIRE THAT THE ROUTE OR PORTION THEREOF WILL, OR HAS CAUSED CONFLICT DUE TO IT HAVING BEEN APPROVED BASED ON INCORRECT OR FALSE INFORMATION SUPPLIED TO THE BOARD OR AS A RESULT OF AN ERROR. IN SUCH INSTANCE THE OPERATING LICENCE MUST BE RETURNED TO THE BOARD FOR CORRECTION.
	9. THE VEHICLE MUST BE COVERED BY MOTOR VEHICLE INSURANCE AS WELL AS PERSONAL LIABILITY INSURANCE
12.4	Route 4 4. RETURN JOURNEY: 4.1 DURBAN TO UMLAZI (A,B,C & W)
	FROM THE TAXI RANK ON RUSSELL STREET, ALONG RUSSELL STREET, LEFT INTO LEOPOLD STREET, INTO MARKET ROAD, INTO CHIEF ALBERT LUTHULI FREEWAY (M4), INTO MANGOSUTHU HIGHWAY (M30) OFF – RAMP, INTO MANGOSUTHU HIGHWAY, RIGHT INTO SOLOMON MAHLANGU ROAD, AND PROCEED ALONG ANY OF ROUTES (1) OR (2) IN REVERSE TO THE STARTING POINT.
	4.2. EZINMBUZINI TO UMLAZI (A, B, C & W)
	FROM EZIMBUZINI TAXI RANK, RIGHT INTO PRINCE MCWAYIZENI ROAD, INTO SIBUSISO MADAKANE ROAD, LEFT INTO MANGOSUTHU HIGHWAY , RIGHT INTO SOLOMON MAHLANGU ROAD, LEFT INTO VENIYENI ROAD AND PROCEED ALONG ROUTES (1) OR (2) TO THE STARTING POINT.
1	

		transport Department: Transport Province of KwaZulu-Natal	GAZETTE LGKZNG12-2018-JUL REGION: ALL
12.5	ROUTES	6	
	CONDITIC	DNS:	
		NGERS MAY BE PICKED UP AND/OR SET DOWN ONLY AT DESIGNATE HICH SHALL EXCLUDE BUS STOPS.	D TAXI RANK OR TAXI
	-	E INBOUND TRIP TO DURBAN, NO PASSENGERS MAY BE PICKED UP E G (M4) CHIEF ALBERT LUTHULI FREEWAY UNTIL REACHING RUSSELL	
		E RETURN TRIP TO UMLAZI, NO PASSENGERS MAY BE SET DOWN UN UTHU HIGHWAY.	TIL REACHING
		OR RANKING ON PRIVATE PROPERTY IS NOT PERMITTED WITHOUT ANDLORD, A COPY OF WHICH MUST BE SUPPLIED TO THE BOARD.	WRITTEN PERMISSION
	ROUTE, A DOWN OF	UT HAVING ENTERED INTO AN AGREEMENT WITH OTHER OPERATOR AS CONTEMPLATED BY SECTION 88(2)(B) OF ACT 22 OF 2000, THE PIC PASSENGERS ON SUCH ROUTE IS NOT PERMITTED. A COPY OF SU LIED TO THE BOARD.	KING UP OR SETTING
	ACCOMO	IKS, WHETHER ON – STREET OR OFF – STREET, ONLY THE TAXIS TH DATED IN THE DEMARCATED AREA MAY OCCUPY THE RANK, EXCES ERE AT DESIGNATED HOLDING AREAS.	
	MUNICIPA	PERMITS OR LETTERS OF AUTHORITY MUST BE PRODUCED IN RESPI AL AREAS, IN PARTICULAR MAJOR TOWNS AND CITIES AND IN PARTIC IAL DESTINATIONS.	
	HAS BEEN SHOULD I DUE TO IT THE BOAN	LOCATION OF ANY ROUTE OR PORTION OF A ROUTE IS SUBJECT TO N APPROVED AND ALLOCATED IN GOOD FAITH AND THAT SUCH ROU IT TRANSPIRE THAT THE ROUTE OR PORTION THEREOF WILL, OR HA T HAVING BEEN APPROVED BASED ON INCORRECT OR FALSE INFOR RD OR AS A RESULT OF AN ERROR. IN SUCH INSTANCE THE OPERAT ED TO THE BOARD FOR CORRECTION.	TE WILL BE INVALID S CAUSED CONFLICT MATION SUPPLIED TO
		HICLE MUST BE COVERED BY MOTOR VEHICLE INSURANCE AS WELL INSURANCE	AS PERSONAL

*			transport		GAZETTE
2			Department:		
			Transport		REGION: ALL
	SISUKU	SUITE SUITE	Province of KwaZulu-Natal		REGION. ALL
1)	Ар	plication N	lumber: APP0101009	2)	Gazette Number: LGKZNG12-2018-JUL
3)	ID	NO. 52092	3 LUTHULI 50441088 MTWALUME TAXI ASSOCIATION	4)	Applicant Address: P.O BOX 193 UMTWALUME 4186
5)		isting Lice NO. 48100	nce Holder: MA LUTHULI 85210084	6)	Existing Licence Holder Address: P O BOX 46099 HIBBERDENE KWAZULU-NATAL KWA-ZULU NATAL 4220
7)	Ту	pe of appli	cation: DECEASED TRANSFER	8)	Operating Licence Number: LGKZN1003000532
9)			: MINIBUS	10)	1 X 15 (SEATED) + 0 (STANDING)
· ·		gion: UGU	OGWINI		
12.1		LEFT INTO SHEPSTC STREET A AVENUE -OR- ALONG O NELSON I	D HIBBERDENE SPAR TAXI RANK DROP AN	ND PIC INTO I T ALO DNE TA DNE TA	BAISLY STREET RIGHT TURN INTO CONNOR ING LEFT TURN INTO NELSON MANDELA AXI RANK. HURCH ROAD ALONG LEFT TURN INTO ORT SHEPSTONE TAXI RANK OR ALONG
12.2		FROM MT NO.79,LEI TO N2 FR UMZINTO -OR- FROM MT ESPERAN INTO UMZ HOSPITAI DROP OF RETURN M ALONG LI RIGHT TU RIGHT TU -OR- RETURN I	WALUME ALONG OLD MAIN ROAD UMZINT FT TURN INTO N2 FREEWAY LEFT TURN IN EEWAY ALONG LEFT TURN INTO PARK RY , RIGHT TURN INTO UMZINTO ALONG LEF WALUME TAXI RANK LEFT TURN INTO UM IZA MAIN ROAD TO UMZINTO ALONG RIGH INTO TAXI RANK OR RIGHT TURN INTO PA L RIGHT TURN INTO SCOTTBURGH HOSPI F OR ALONG PENNINGTON DROP OFF RE JOURNEY AIN ROAD UMZINTO LEFT TURN INTO PAR FT TURN INTO IFAFA BEACH 84 DROP BA RN ALONG MTWALUME 79 LEFT TURN INT RN INTO MTWALUME TAXI RANK.	ZINTC TUR ZINTC TUR ZINTC TINT ARK R TAL RI NISHA CK IN O PO	GHT TURN INTO MTWALUME STATION AFA BEACH NO.84 DROP AND PICK UP BACK IMZINTO 104 ALONG WEST OF PARK RYNIE TO N INTO UMZINTO TAXI RANK. O OLD MAIN ROAD ALONG LEFT TURN INTO O UMZINTO MAIN ROAD ALONG RIGHT TURN YNIE OLD MAIN ROAD ALONG SCOTTBURGH IGHT TURN INTO SCOTTBURGH TAXI RANK W STATION BACK TO UMZINTO TAXI RANK. NIE ROAD RIGHT TURN INTO N2 FREEWAY TO N2 FREEWAY LEFT TURN INTO UMZUMBE
12.3		ALONG M TURN INT	ME TO HIBBERDENE TWALUME TAXI RANK TO HIBBERDENE LE O MTWALUME STATION 79 RIGHT TURN IN ENE SPAR TAXI RANK.		JRN INTO UMZINTO OLD MAIN ROAD, RIGHT 2 FREEWAY ALONG LEFT TURN INTO

	transport Department: Transport Province of KwaZulu-Natal	GAZETTE LGKZNG12-2018-JUL REGION: ALL
12.4	1.7 FROM MTWALUME TAXI RANK TO UMZUMBE ALONG ISIPOFU ROAD P73 ALONG LEFT TURN INTO PEAKSTON D946, ALONG RETURN FROM KWAHLONGWA STORE PICK AND TAXI RANK D949 LEFT TURN INTO ETSHENI D950 PICK AND DRC AUTHORITY TO HIBBERDENE. -OR- ALONG KWAHLONGWA TRIBAL AUTHORITY ROAD RIGHT TURN ROAD RIGHT TURN INTO BAISLY STREET ALONG LEFT TURN IN TURN TO REYNOLD STREET ALONG LEFT TURN TO PORT SHEP RETURN JOURNEY	DROP BACK TO MORRISONS CLINIC OP ALONG KWAHLONGWA TRIBAL INTO PORT SHEPSTONE OLD MAIN TO CONNOR STREET ALONG RIGHT
	USE THE SAME ROUTES AS ABOVE. ALL LOCAL ROUTES DROP	AND PICK UPS.
12.5	MTWALUME TO DURBAN METRO FROM MTWALUME TAXI RANK, TURTON, ALONG ISIPOFU ROAD (ALBERT LUTHULI FREEWAY), LEFT INTO MOORE ROAD OFF-RA LEFT INTO ETNA LANE AND PROCEED TO AN APPROVED TAXI F ROAD AND WARWICK AVENUE AND RETURN AS PER 1.1.	MP, RIGHT INTO WARWICK AVENUE,
	FROM AN APPROVED TAXI RANK AT THE CORNER OF WARWICH INTO WARWICK AVENUE, RIGHT INTO ALICE STREET, RIGHT INT ROAD, INTO M4 (ALBERT LUTHULI FREEWAY) ALONG THE M4, IN DESCRIBED IN 1, TO THE MTWALUME TAXI RANK.	TO MARKET ROAD, LEFT INTO MOORE
12.6	MTWALUME TO PORT SHEPSTONE	
	FROM MTWALUME TAXI RANK, ALONG ISIPOFU ROAD TO OLD M HIBBERDENE) LEFT INTO HIBBERDENE SPAR TAXI RANK (DROP SHEPSTONE OLD MAIN ROAD, TURN RIGHT INTO BAISLY STREE INTO REYNOLD STREET, LEFT INTO NELSON MANDELA AVENUE RANK. OR	AND PICK UP) LEFT INTO PORT
	ALONG MAIN ROAD, RIGHT INTO ANGLICAN CHURCH ROAD, LEI RIGHT INTO PORT SHEPSTONE TAXI RANK. OR	T INTO NELSON MANDELA AVENUE,
	ALONG MARBURGH ROAD INTO INDUSTRIAL AREA, DROP AND I SHEPSTONE TAXI RANK ALONG THE SAME ROUTE.	PICK AND RETURN INTO PORT
	RETURN JOURNEY ALONG NELSON MANDELA AVENUE RIGHT INTO REYNOLD STR INTO DURBAN OLD MAIN ROAD TO HIBBERDENE AND INTO ISIP MAGESTERIAL DISTRICT COURT AT TURTON INTO MTWALUME IOR	OFU OLD MAIN ROAD TO UMZUMBE
	LEFT INTO ISIPOFU ROAD TO MABHELENI SHAYA MOYA TAXI RATO MTWALUME TAXI RANK.	ANK, DROP AND PICK UP, AND RETURN
	FROM MTWALUME TAXI RANK ALONG KWAHLONGWA TRIBAL A SHEPSTONE OLD MAIN ROAD, RIGHT INTO BAISLY STREET, LE RIGHT INTO REYNOLD STREET INTO PORT SHEPSTONE TAXI R INTO REVERSE.	FT INTO CONNOR STREET ALONG



Province of KwaZulu-Natal

Transport

GAZETTE

LGKZNG12-2018-JUL

REGION: ALL

12.7 MTWALUME TO UMZINTO

FROM MTWALUME TAXI RANK ALONG ISIPOFU OLD MAIN ROAD TO UMZINTO, RIGHT INTO MTWALUME STATION, NO 79, LEFT INTO N2 FREEWAY, LEFT INTO IFAFA BEACH, NO R84 (DROP AND PICK UP) AND RETURN TO N2 FREEWAY, ALONG N2, LEFT INTO PARK RYNIE AND PROCEED TO UMZINTO ALONG R104 WEST, RIGHT INTO UMZINTO AND PROCEED TO UMZINTO TAXI RANK. OR FROM MTWALUME TAXI RANK LEFT INTO AND ALONG UMZINTO OLD MAIN ROAD, LEFT INTO

EROM MTWALUME TAXI RANK LEFT INTO AND ALONG UMZINTO OLD MAIN ROAD, LEFT INTO ESPERANZA MAIN ROAD TO UMZINTO, RIGHT INTO UMZINTO MAIN ROAD AND PROCEED RIGHT INTO UMZINTO TAXI RANK. OR

RIGHT INTO PARK RYNIE OLD MAIN ROAD AND PROCEED TO SCOTTBURGH HOSPITAL, RIGHT TURN INTO SCOTTBURGH TAXI RANK, DROP OFF, AND PROCEED ALONG THE SAME ROUTE TO UMZINTO.

RETURN JOURNEY:

ALONG MAIN ROAD, R104 FROM UMZINTO, LEFT INTO PARK RYNIE ROAD RIGHT INTO N2 FREEWAY, LEFT INTO IFAFA BEACH, R84 DROP AND RETURN INTO N2 FREEWAY, LEFT INTO UMZUMBE RIGHT TURN ALONG MTWALUME WEST SIDE OF MTWALUME R79 LEFT INTO PORT SHESPTONE OLD MAIN ROAD ALONG ISIPOFU ROAD, RIGHT INTO MTWALUME TAXI RANK. OR

FROM UMZINTO TAXI RANK ALONG MAIN ROAD RIGHT TURN INTO HIBBERDENE OLD MAIN RIGHT INTO MTWALUME TAXI RANK.

		transport Department: Transport Province of KwaZulu-Natal		GAZETTE LGKZNG12-2018-JUL REGION: ALL
1)	Application	Number: APP0101010	2)	Gazette Number: LGKZNG12-2018-JUL
3)	ID NO. 68071	OUGLAS MBUSO NTULI 175463084 : NDWEDWE-QADI TAXI ASSOCIATION	4)	Applicant Address: 567 NEWLANDS WEST DRIVE NEWLANDS WEST DURBAN KWA-ZULU NATAL 4037
5)		ence Holder: NOT APPLICABLE APPLICABLE	6)	Existing Licence Holder Address: NOT APPLICABLE
7)	Type of appl	ication: NEW OPERATING LICENCE	8)	Operating Licence Number: NOTAVAILABLE
9)	Vehicle Type	: MINIBUS	10)	1 X 15 (SEATED) + 0 (STANDING)
11)	Region: GRE	EATER NORTH		
12.1	FROM E PROCEE FROM EM TURN RIG (R102), IN .FROM SG UMGENI ROAD (M (A3825) B EMKHAB 3.FROM S INTO CAN KWAMAS (P259),TL	D TO ESKEBHENI AREA INTO OLD ROM MATABETULU ROAD (D1610), TURN RIG GHT INTO INANDA ROAD (M25), INTO K ITO UMGENI ROAD (R102), INTO SOLD OLDIERS WAY TAXI RANK ,TURN RIGH ROAD (R102),INTO NORTH COAST RO 25),TURN LEFT INTO (P100),TURN LEF SACK INTO OLD ROAD (P259),TURN RIG ELA RANK.ALTERNATIVELY SOLDIERS WAY RANK TURN RIGHT INT NONGATE ROAD,INTO N3 FREEWAY,TU	ABELA RAN AD (P259), GHT INTO ((WAMASHL DIERS WAY IT INTO FIE DAD (R102), IT INTO OLI GHT INTO OLI GHT INTO E TO FIELD S URN RIGHT 5),TURN LE DACK INTO	FT INTO (P100), TURN LEFT INTO OLD ROAD

1)	Application	transport Department: Transport Province of KwaZulu-Natal	2)	GAZETTE LGKZNG12-2018-JUL REGION: ALL Gazette Number: LGKZNG12-2018-JUL
3)	Applicant: B ID NO. 41022	NXELE 55319089 KWANDENGEZI TAXI OWNERS	4)	Applicant Address: K 90 KWADABEKA CLERNAVILLE KWA-ZULU NATAL 3610
5)	Existing Lice ID NO. NOT A	nce Holder: NOT APPLICABLE APPLICABLE	6)	Existing Licence Holder Address: NOT APPLICABLE
7)	Type of appli	cation: NEW OPERATING LICENCE	8)	Operating Licence Number: LKNKZN0127670
9)	Vehicle Type	: MINIBUS	10)	1 X 15 (SEATED) + 0 (STANDING)
11) 12.1		BAN WEST DENGEZI TO PINETOWN AND RETURN		
	along O left into Westme Main Ro Pinetow along th 1.2 Kwano Rank in Road, tr Road, tr into She the And Road, O return to route in	Kwandengezi Taxi Rank in Tom-Tom Road, rig Id Richmond Road (MR518 which becomes M the M1, proceed into and along Richmond Ro ad and back into Richmond Road, into and al bad, turn right into Anderson Street Taxi Rank rn, and return to Kwandengezi Taxi Rank gene ie same route in the opposite direction. Iengezi to New Germany and return: From Kw Tom-Tom Road, right into and along Old Rich urn left into the M1, proceed into and along Rich to and along Old Main Road, into Crompton S epstone Road (M32), into Eston Road and pro erson Street Taxi Rank along Crompton Street Benugie Road, Old Main Road into Anderson the opposite direction.	IR468; ad, int ong O in erally vanden mond chmon Street, ceed to t, Laut Street), turn o Id Igezi Taxi d o th
12.2	2.1 From H along O Highwa Road, ir Warwick and pro ngezi Ta opposite 2.2 From H along O left into on-ramp the Wee Street, i Pine Str and pro ngezi Ta	DENGEZI TO DURBAN AND RETURN. (wandengezi Taxi Rank in Tom-Tom Road, rig Id Main Road, into the M1 which bebomces H y in an Easterly direction and proceed into Gri to South Coast Road, into M7, into Umbilo Ro < Avenue, into Alice Street, left into Leopold S ceed to Cannongate Taxi Rank, and return to axi Rank generally along the same rooute in the e direction. (wandengezi Taxi Rank in Tom-Tom Road, rig Id Richmond Road (MR518 which becomes M M1, proceed into and along Richmond Road to to the N3, turn right onto the N3 and proceed stern Freeway (East) into Old Dutch Road, into nto Soldiers' Way, right into Queen Street, into reet, into Russel Street, left into Leopold Street ceed to Cannongate Taxi Rank, and return to axi Rank generally along the same route in the e direction.	igginso msby bad, in treet Kwano e ght into (R468) to the d along b Alice b Alice t Kwano Kwano	on to de- o and), turn

			transport Department: Transport Province of KwaZulu-Natal		GAZETTE LGKZNG12-2018-JUL REGION: ALL	
1)	Ар	plication N	Number: APP0101034	2)	Gazette Number: LGKZNG12-2018-JUL	
3)	Ap ID As	plicant: SI NO. 55022	E NDLOVU 30717084 CLERMONT AND KWADABEKA TAXI	4)	Applicant Address: 106 WESTVILLE ROAD WESTVILLE DURBAN KWA-ZULU NATAL 3629	
5)			nce Holder: NOT APPLICABLE APPLICABLE	6)	Existing Licence Holder Address: NOT APPLICABLE	
7)	Ту	pe of appli	cation: NEW OPERATING LICENCE	8)	Operating Licence Number: LKNKZN018676	
9)	Ve	hicle Type	: MINIBUS	10)	1 X 15 (SEATED) + 0 (STANDING)	
11)	Re	gion: DUR	BAN WEST			
12.1	.1 Route 1 B Kwa-Dabeka A to Pinetown and return From Kwa-Dabeka A Taxi Rank, passing KK Hostel turn left into North Road, turn left into 3rd Avenue, joining Dinkelman Road, turn right into Shepstone Road, turn right into Crompton Street, turn right into Union Lane, turn left into Glenugie Road joining Moodie Street, turn left into Hill Street, into Hill Street Taxi Rank and return with Hill Street, turn left into Moodie Street join Street join Glenugie Road turn right into Lauth Street, turn left into Crompton Street, turn left into Shepstone Road turn right into Dinkelman Road turn left into North Road, and proceed to Kwa-Dabeka"A" Taxi Rank.					
12.2	 Route 2 B Kwa-Dabeka A to Durban and return From Kwa-dabeka A Taxi Rank, passing KK Hostel turn left into North Road, turn right into 3rd Avenue join Dinkelman Road, joining Otto Volek Road,join Stapleton Road, join M13, join N3 turn right into Western Freeway, turn right into Grey Street turn left into West Street, turn left into Aliwal Street, turn left into Pine Street, turn right into Russel Street, turn left into Leopold Street, to City market, University Avenue turn right into Rank No. 231 Warwick Avenue and return with Warwick Avenue turn left into Cannongate Road along N3 off ramp and using the same route in the opposite direction and proceed to Kwa-Dabeka "A" Taxi Rank. 					
12.3						
12.4	Route 3 B Kwa-Dabeka D to Pinetown and return From Kwa-dabeka D Taxi rank. passing Kwa-Dabeka Clinic turn right into North Road, turn right into 3rd Avenue join Dinkelman Road, turn right into Shepstone Road, turn right Crompton Street, turn right into Union Lane, turn left into Glenugie Road join Moodie Street, turn right into Hill Street, into Hill Taxi Rank and return with Hill Street , turn left into Moodie Street join Glenugie Road, turn right into Lauth Street, turn left into Crompton Street, turn left into Sheptone Road, turn right into Dinkelman Road, turn left into 1st Avenue left into North Road and proceed to Kwa-Dabeka "D" Taxi Rank.					
12.5						



Transport Province of KwaZulu-Natal GAZETTE LGKZNG12-2018-JUL REGION: ALL

	Flovince of Rwazulu-Natal
12.6	Route 5 B KK Hostel to Durban From KK Taxi Rank turn left into North Road turn right into 12th Street join Dinkelman Road Otto Volek Road join Stapleton Road turn right into M13 join N3 turn right into Western Freeway, turn right into Grey Street turn left into West Street turn left into Ailway Street turn left into Pine Street, turn right into Russel Street, turn left into leopold Street, to City Market, University Avenue trn right into Rank No.231/ Warwick Avenue and return and return with Warwick Avenue turning left into Cannongate Road along N3 off ramp and using the same route proceeding to KK Hostel Taxi Rank.
12.7	Route 6 B KK Hostel to Pinetown From KK Rank turn left into North Road turn right into 12th Street join Dinkelman Road turn right into Shepstone Road turn right into Crompton Street turn right into Union lane turn left into Glenugie Road join Moodie Street turn left into Hill Street into Hill Street Taxi Rank and return with Hill Street turn left into Moodie Street join Glenugie Road turnright into Lauth Street turn left into Crompton Street turn left into Shepstone Road turn right into Dunkelman Road turn right into 1st Avenue turn left into North Road turn right into and into KK Taxi Rank.
12.8	Route 7 B KK Hostel to Westmead / Motaala Farm From KK Taxi Rank turn left into North Road, turn right into 12th Street, join Dinkelman Road turn right into Shepstone Road turn left into Crompton Street turn right into Lauth Street turn left into Glenugie Road turn right into Old Main Road, Richmond Road turn right into Trafford Street join Goodwood Road turn left into Mahogany Road to a Designated Taxi Stop and return along the same route to KK Taxi Rank. (11) KK to Westmead / Metrofile From KK Taxi Rank turn left into North Road turn right into 12th Street join Dinkelman Road turn right into Shepstone Road turn right into Crompton Street turn right into Laught Street turn left into Glenugie Road turn right into Old main Road Richmond Road turn right into Trafford Street join Hillclimb Road to Monza Road to a designated Taxi Stop and return along the same route to KK Taxi Rank. (111)KK to Westmead / Bakery From KK Taxi Rank turn left into North Road, turn right into 3rd Avenue join Dinkelman Road turn right into Shepstone Road turn right into Crompton Street turn right into Laught Road, turn left into Glenugie road, turn right into Old main Road Richmond Road turn right into Alexande Road, turn left into Malcom Road turn right into Shepstone Road turn right into Clark Road turn right into Alexander Road to a designated taxi stop and return along the same route to KK Taxi Rank.
12.9	Route 8 B Clermont to Durban and return From Clermont Taxi Rank turn right into Clermont Road turn left into Otto Volek Road join Stapleton Road, turn right into M13 join N3, Western Free Way turn right into Grey Street turn left into West Street turn left into Aliwal Street turn left into Pine Street, turn right into Russel Street, turn left into Leopold, join Market Street, University Avenue turn right into Rank No. 231 Warwick Avenue and return with Warwick Avenue turn left into Cannongate Road into N3 off ramp and use same route to Clermont Taxi Rank.
12.10	Route 9 B Clermont to Pinetown and return From Clermont Taxi Rank urn right into Clermont Road join Posselt road join Shepstone Road, turn right into Crompton Street, turn right into Union lane, turn left into Glenugie Road join Moodie, turn right into Hill Street into Hill Street Taxi Rank and return with Hill Street turn left into Moodie Street join Glenugie Road turn right into Laught Street, turnleft into Crompton Street, turn left into Shepstone Road join Polsselt Road Clermont Road join Clermont Road turn right into North to Clermont Taxi Rank.
12.11	Route 10 B Clermont to Westmead and return From Clermont Taxi Rank turn right into Clermont Road join Posselt Road Shepstone road, turn right into Crompton Street turn right into Laught Street turn left into Glenugie Road, turn left into Old Main Road, join Richmond Road, turn right into Trafford road join Goodwood Road, turn left into Mahogany Road a to a designated Taxi Stop and return along the same route to Clermont Taxi Rank. (ii)Clermont to Westmead/Metrofile and return From Clermont Taxi Rank turn right into Clermont Road join Posselt Road join Shepstone Road turn right into Crompton Street turn right into Laught Street turn left into Glenugie Road turn right into Old Main Road join Richmond Road turn right into Trafford Road join Hillclimb Road to Monza Road to a designated Taxi Stop and return to Clermont Taxi Rank along the same route. (iii) Clermont to Westmead/Bakery and return From Clermont Taxi Rank turn right into Clermont Road join Posselt Road join Shepstone Road turn right into Crompton Street turn right into Trafford Road join Hillclimb Road to Monza Road to a designated Taxi Stop and return to Clermont Taxi Rank along the same route. (iii) Clermont to Westmead/Bakery and return From Clermont Taxi Rank turn right into Clermont Road join Posselt Road join Shepstone Road turn right into Crompton Street turn right into Laught Street turn left into Glenugie Road turn right into Old Main Road join Richmond Road turn right into Alexander Road turn left to Malcolm Road turn right into Circuit Road turn right into Clark Road turn left into Alexander Road to a deignated Taxi Stop and return along the same route to Clermont Taxi Rank.

CONTINUES ON PAGE 130 - PART 2

This gazette is also available free online at www.gpwonline.co.za



KwaZulu-Natal Province KwaZulu-Natal Provinsie

Isifundazwe saKwaZulu-Natali

Provincial Gazette • Provinsiale Koerant • Igazethi Yesifundazwe

(Registered at the post office as a newspaper) • (As 'n nuusblad by die poskantoor geregistreer) (Irejistiwee njengephephandaba eposihhovisi)


PIETERMARITZBURG

Vol. 12

19 JULY 2018 19 JULIE 2018 19 KUNTULIKAZI 2018

No. 1975

PART2 OF 2



q



Transport Province of KwaZulu-Natal **GAZETTE** LGKZNG12-2018-JUL REGION: ALL

12.12	Route 8 A Clermont to Durban and return From Clermont Taxi Rank turn right into Clermont Road, join Posselt Road,turn left into Otto Volek Road Join Stapleton Road, turn right into M13 join N3,Western Free Way, turn right into Grey Street,turn left into West Street,turn left into Aliwal Street,turn left into Pine Street,turn right into Russel Street, turn left into Leopold Street, join Market Street,University Avenue turn right into Rank No.231 Warwick Avenue and return with Warwick Avenue,turn left into Cannongate Road onto N3 off Ramp and use same route to Clermont Taxi Rank.
12.13	Route 9 A Clermont to Pinetown and return From Clermont Taxi Rank turn right into Clermont Road join Posselt Road join Shepstone Road,turn right into Crompton Street,turn right into Union Lane, turn left into Glenugie Road join Moodie Street,turn right into Hill Street into Hill Street Taxi Rank ans return with Hill Street turn left into Moodie Street join Glenugie Road,turn right into Lauth Street,turn left into Crompton Street,turn left into shepstone Road join Posselt Road join Clermont Road turn right into North Road to Clermont Taxi Rank
12.14	Route 10 A (i)Clermont to Westmead and return From Clermont Taxi Rank turn into Clermont Road join Posselt Road join Shepstone Road,turn right into Crompton Street,turn right into Laught Street,turn left into Glenugie Road,turn left into Old Main Road,join Richmond Road,turn right into Trafford Road join Goodwood Road,turn left into Mahogany Road a to a designated Taxi Stop and return along the same route to Clermont Taxi Rank. (ii) Clermont to Westmead/Metrofile and Return From Clermont Taxi Rank turn right into Clermont Road join Posselt Road join Shepstone Road,turn right into Crompton Street, turn right into Lauth Street,turn left into Glenugie Road,turn right into Old Main Road join Richmond Road,turn right into Trafford Road join Hillclimb Road to Monza to a designated Taxi Stop and return to Clermont Taxi Rank along the same route. (iii) Clermont to Westmead/bakery and return From Clermont Taxi Rank turn right into Clermont Road join Posselt Road Shepstone Road,turn right into Crompton Street, turn right into Trafford Road join Posselt Road Shepstone Road,turn right into Crompton Street,turn right into Lauth Street,turn left into Glenugie Road turn right into Old Main Road join Richmond Road,turn right into Lauth Street,turn left into Glenugie Road turn right into Old Main Road join From Clermont Taxi Rank turn right into Clermont Road join Posselt Road Shepstone Road,turn right into Crompton Street,turn right into Lauth Street,turn left into Glenugie Road turn right into Old Main Road join Richmond Road,turn right into Alexander Road,turn left to Malcolm Road,turn right into Circuit Road,turn right into Clark Road,turn left into Alexander Road to a designated Taxi Stop and return along the same route to Clermont Taxi Rank.
12.15	Route 0 CONDITIONS GENERAL CONDITIONS APPLICABLE TO ALL ROUTES: 1).PASSENGERS MAY BE PICKED UP AND/OR SET DOWN ONLY AT DESIGNATED TAXI RANKS OR TAXI STOPS, WHICH SHALL EXCLUDE BUS STOPS. 2)ON THE INBOUND TRIP TO DURBAN,NO PASSENGERS MAY BE PICKED UPEN ROUTE FROM ENTERING THE N3,UNTIL REACHING UNIVERSITY AVENUE TAXI RANK NO.231 3)ON THE TRIP TO MOLWENI WYEBANK,NO PASSENGERS MAY BE SET DOWN UNTIL REACHING M13. 4)ENTRY OR RANKING ON PRIVATE PROPERTY IS NOT PERMITTED WITHOUT THE WRITTEN PERMISSION OF THE LANDLORD,A COPY OF WHICH MUST BE SUPPLIED TO THE BOARD. 5)WITHOUT HAVING ENTERED INTO AN AGREEMENT WITH OTHER OPERATORS ON A COMMON ROUTE,AS CONTEMPLATED BY SECTION 88(2) OF ACT 2000,THE PICKING UP OR SETTING OF PASSENGERS ON SUCH AGREEMENT MUST BE SUPPLIED TO THE BOARD. 6)AT RANKS,WHETHER ON-STREET OR OFF-STREET,ONLY THE TAXIS THAT CAN BE ACCOMADATED IN THE DEMARCATED AREA MAY OCCUPY THE RANK. EXCESS VEHICLES MUST HOLD ELSEWHERE. 7)RANK PERMITS OR LETTERS OF AUTHORITY MUST BE PRODUCED IN RESPECT OF ALL RANKS IN MUNICIPAL AREAS, IN PARTICULAR MAJOR TOWNS AND CITIES AND IN PARTICULAR INTER- PROVINCIAL DESTINATIONS. 8)THE ALLOCATION OF ANY ROUTE OR PORTION OF ROUTE IS SUBJECT TO THE CONDITION THAT IT HAS BEEN APPROVED AND ALLOCATED IN GOOD FAITH AND THAT SUCH ROUTE WILL BE INVALID SHOULD IT TRANSPIRE THAT THE ROUTE OR PORTION THERE OF WILL,OR HAS CAUSED CONFLICT DUE TO IT HAVING BEEN APPROVED BASED ON INCORRECT OR FALSE INFORMATION SUPPLIED TO THE BOARD OR AS RESULT OF AN ERROR.IN SUCH INSTANCE THE OPERATING LICENCE MUST BE RETURNED TO THE BOARD FOR CORRECTION. 9)THE VEHICLE MUST BE COVERED BY MOTOR VEHICLE INSURANCE AS WELL AS PERSONAL LIABILITY INSURANCE.

		transport Department: Transport Province of KwaZulu-Natal		GAZETTE LGKZNG12-2018-JUL REGION: ALL
12.16	From Kwa Dinkelman left into Gl Street, turr	EKA A TO PINETOWN AND RETURN - Dabeka A Taxi Rank, passing KK Hostel tur n Road, turn right into Shepstone road, turn rig enugie Road joining Moodie Street, turn left in n left into Moodie Street join Glenugie Road tu to Shepstone Road turn right into Dinkelman	ght into Crompton Street, turn r nto Hill Street, into Hill Street T urn right into Lauth Street, turn	ight into Union Lane, Turn axi Rank and return with Hill left into Crompton Street,
12.17	From Kwa join Dinkel turn left int Street, turn turn left int	A EKA D TO PINETOWN Dabeka, D Taxi Rank, passing Kwa- Dabeka man Road, turn right into Shepstone Road, tu to Glenugie Road join Moodie Street, turn righ n left into Moodie Street join Glenugie road, tu to Shepstone Road, Turn right into Dinkelmar o Kwa Dabeka "D" Taxi Rank.	urn right into Črompton Street, nt into Hill Street, into Hill Taxi l urn right into Lauth Street, turn	turn right into Union Lane, Rank and return with Hill left into Crompton Street,
12.18	From Kwa join Dinkle right into G Russel Str 231 Warw	A EKA D TO DURBAN AND RETURN Dabeka D Taxi Rang, passing Kwa-Dabeka man Road, join Otto Volek Road, join Staplet Grey Street, turn left into West Street, turn left eet, turn left into Leopold Street, turn right int ick Avenue and return with Warwick Avenue, same route in the opposite direction and proc	on Road, turn left to M13, join into Aliwal Street, turn left into o City Market, University Avenu turn left into Cannongate Road	N3, Western Free Way, turn Pine Street, turn right into ue, turn right into Rank No. I along N3 Off Ramp and
12.19	From KK 1 join Staple left into We Leopold S Warwick A	A EL TO DURBAN AND RETURN Faxi Rank turn left into North Road, turn right ton Road, turn right into M13 join N3, turn rig est Street, turn left into Ailwal Street, turn left treet, to City Market, University Avenue, turn avenue turning left into Cannongate Road alou Taxi Rank	ht into Western Freeway, turn i into Pine Street, turn right into right into Rank No. 231/ Warwi	right into Grey Street, turn Russel Street, turn left into ck Avenue and return with
12.20	From KK F Road, turn turn left inf Glenugie r	A EL TO PINETOWN Rank turn left into North Road, turn right into 1 right into Crompton Street, turn right into Un to Hill Street into Hill Street Taxi Rank and ref road, turn right into Lauth Street, turn left into Iman road, turn right into 1st Avenue, turn left	ion Lane, turn left into Glenugie turn with Hill Street, turn left into Crompton Street, turn left into	e road, join Moodie Street, o Moodie Street, join Shepstone Road, turn right

		transport Department: Transport Province of KwaZulu-Natal		GAZETTE LGKZNG12-2018-JUL REGION: ALL
12.21	From KK Shepston into Old M road to a (ii) KK TO From KK Road, turn Glenugie to Monza (iii) KK TO From KK Road, turn Glenugie Malcom F	STEL TO WESTMEAD/ MOTA Taxi Rank turn left into North F e Road, turn left into Cromptor Main Road, Richmond Road, tu designated taxi stop and return O WESTMEAD/ METROFILE A Taxi Rank turn left into North F n right into Shepstone Road, tu Road, turn right into Old Main Road to a designated taxi stop O WESTMEAD/BAKERY AND Taxi Rank turn left into North F n right into Shepstone Road, tu Road, turn right into Old Main Road, turn right into Old Main Road, turn right into Old Main Road, turn right into Old Main	Road, turn right into 12th Street, join Dinkel of Street, turn right into Lauth Street, turn le rn right into Trafford Street, join Goodwood of along the same route to KK Taxi Rank. ND RETURN Road, turn right into 12th Street join Dinkel urn right into Crompton Street, turn right into Road, Richmond Road, turn right into Traf o, and return along the same route to KK T	ft into Glenugie Road, turn right d Road, turn left into Mahogany man to Laught Street, turn left into ford Street join Hillclimb Road, axi Rank. man to Laught Road, turn left into cander Road, turn left into
12.22	From Ran Caversha	TO PINETOWN AND RETUR k No. 231 taking Cannongate	N Road Off-Ramp, join N3, to join M13 to joi t turn left into Hill Street and into Hill Stree	

	bepartment: Transport Province of KwaZ				GAZETTE LGKZNG12-2018-JUL REGION: ALL
1)	Application Number: APP01010	35	2)	Gazette Number: LG	KZNG12-2018-JUL
	Applicant: SE NDLOVU ID NO. 5502230717084 Association: CLERMONT AND P OWNERS ASS.	WADABEKA TAXI	4)	Applicant Address: 106 WESTVILLE ROA WESTVILLE DURBAN KWA-ZULU NATAL 3629	AD
5)	Existing Licence Holder: NOT A ID NO. NOT APPLICABLE	PPLICABLE	6)	Existing Licence Ho NOT APPLICABLE	lder Address:
7)	Type of application: NEW OPER	RATING LICENCE	8)	Operating Licence N	lumber: LKNKZN018679
9)	Vehicle Type: MINIBUS		10)	1 X 15 (SEATED) + 0	(STANDING)
11)	Region: DURBAN WEST				
12.1	Route 1 B Kwa-Dabeka A to Pinetown an From Kwa-Dabeka A Taxi Ran Dinkelman Road, turn right into left into Glenugie Road joining Street, turn left into Moodie Str Crompton Street, turn left into proceed to Kwa-Dabeka"A" Ta	ik, passing KK Hostel tur o Shepstone Road, turn Moodie Street, turn left reet join Street join Glen Shepstone Road turn rig	right into into Hill ugie Roa	Crompton Street, turn Street, into Hill Street T ad turn right into Lauth S	right into Union Lane , turn axi Rank and return with Hill Street, turn left into
12.2					
12.3		k, passing KK Hostel tur Volek Road,join Stapleto left into West Street, tur b Leopold Street, to City th Warwick Avenue turn	n left int on Road, n left inte market, l left into	o North Road, turn right join M13, join N3 turn i o Aliwal Street, turn left University Avenue turn Cannongate Road alor	right into Western Freeway, into Pine Street, turn right right into Rank No. 231
12.4	Route 3 B Kwa-Dabeka D to Pinetown ar From Kwa-dabeka D Taxi rank join Dinkelman Road, turn righ left into Glenugie Road join Mo turn left into Moodie Street join into Sheptone Road, turn right Kwa-Dabeka "D" Taxi Rank.	x. passing Kwa-Dabeka (t into Shepstone Road, t oodie Street, turn right in Glenugie Road, turn rig	turn righ ito Hill Si ght into L	t Crompton Street, turn treet, into Hill Taxi Rank auth Street, turn left int	right into Union Lane, turn and return with Hill Street , o Crompton Street, turn left
12.5	Route 4 B Kwa-Dabeka D to Durban and From Kwa-Dabeka D Taxi Rar join Dinkelman Road, join Otto into Grey Street turn left into W Street turn left into Leopold Str Warwick Avenue and return wi same route in the opposite dire	nk, passing Kwa-Dabeka Volek Road join Staplet Vest Street turn left into A reet turn right into City M th Warwick Avenue turn	ton Road Aliwal St Iarket Ur I left into	d, turn left to M13 join W reet turn left into Pine S niversity Avenue turn rig Cannongate Road alor	Vestern Free Way, turn right Street, turn right into Russel ght into Rank No.231



Department: Transport Province of KwaZulu-Natal **GAZETTE** LGKZNG12-2018-JUL REGION: ALL

12.6	Route 5 B KK Hostel to Durban From KK Taxi Rank turn left into North Road turn right into 12th Street join Dinkelman Road Otto Volek Road join Stapleton Road turn right into M13 join N3 turn right into Western Freeway, turn right into Grey Street turn left into West Street turn left into Ailway Street turn left into Pine Street, turn right into Russel Street, turn left into leopold Street, to City Market, University Avenue trn right into Rank No.231/ Warwick Avenue and return and return with Warwick Avenue turning left into Cannongate Road along N3 off ramp and using the same route proceeding to KK Hostel Taxi Rank.
12.7	Route 6 B KK Hostel to Pinetown From KK Rank turn left into North Road turn right into 12th Street join Dinkelman Road turn right into Shepstone Road turn right into Crompton Street turn right into Union lane turn left into Glenugie Road join Moodie Street turn left into Hill Street into Hill Street Taxi Rank and return with Hill Street turn left into Moodie Street join Glenugie Road turnright into Lauth Street turn left into Crompton Street turn left into Shepstone Road turn right into Dunkelman Road turn right into 1st Avenue turn left into North Road turn right into and into KK Taxi Rank.
12.8	Route 7 B KK Hostel to Westmead / Motaala Farm From KK Taxi Rank turn left into North Road, turn right into 12th Street, join Dinkelman Road turn right into Shepstone Road turn left into Crompton Street turn right into Lauth Street turn left into Glenugie Road turn right into Old Main Road, Richmond Road turn right into Trafford Street join Goodwood Road turn left into Mahogany Road to a Designated Taxi Stop and return along the same route to KK Taxi Rank. (11) KK to Westmead / Metrofile From KK Taxi Rank turn left into North Road turn right into 12th Street join Dinkelman Road turn right into Shepstone Road turn right into Crompton Street turn right into Laught Street turn left into Glenugie Road turn right into Old main Road Richmond Road turn right into Trafford Street join Hillclimb Road to Monza Road to a designated Taxi Stop and return along the same route to KK Taxi Rank. (111)KK to Westmead / Bakery From KK Taxi Rank turn left into North Road, turn right into 3rd Avenue join Dinkelman Road turn right into Shepstone Road turn right into Crompton Street turn right into Laught Road, turn left into Glenugie road, turn right into Old main Road Richmond Road turn right into 3rd Avenue join Dinkelman Road turn right into Shepstone Road turn right into Crompton Street turn right into Laught Road, turn left into Glenugie road, turn right into Old main Road Richmond Road turn right into Alexande Road, turn left into Malcom Road turn right into Circuit Road turn right into Clark Road turn left into Alexander Road to a designated taxi stop and return along the same route to KK Taxi Rank.
12.9	Route 8 B Clermont to Durban and return From Clermont Taxi Rank turn right into Clermont Road turn left into Otto Volek Road join Stapleton Road, turn right into M13 join N3, Western Free Way turn right into Grey Street turn left into West Street turn left into Aliwal Street turn left into Pine Street, turn right into Russel Street, turn left into Leopold, join Market Street, University Avenue turn right into Rank No. 231 Warwick Avenue and return with Warwick Avenue turn left into Cannongate Road into N3 off ramp and use same route to Clermont Taxi Rank.
12.10	Route 9 B Clermont to Pinetown and return From Clermont Taxi Rank urn right into Clermont Road join Posselt road join Shepstone Road, turn right into Crompton Street, turn right into Union lane, turn left into Glenugie Road join Moodie, turn right into Hill Street into Hill Street Taxi Rank and return with Hill Street turn left into Moodie Street join Glenugie Road turn right into Laught Street, turnleft into Crompton Street, turn left into Shepstone Road join Polsselt Road Clermont Road join Clermont Road turn right into North to Clermont Taxi Rank.
12.11	Route 10 B Clermont to Westmead and return From Clermont Taxi Rank turn right into Clermont Road join Posselt Road Shepstone road, turn right into Crompton Street turn right into Laught Street turn left into Glenugie Road, turn left into Old Main Road, join Richmond Road, turn right into Trafford road join Goodwood Road, turn left into Mahogany Road a to a designated Taxi Stop and return along the same route to Clermont Taxi Rank. (ii)Clermont to Westmead/Metrofile and return From Clermont Taxi Rank turn right into Clermont Road join Posselt Road join Shepstone Road turn right into Crompton Street turn right into Laught Street turn left into Glenugie Road turn right into Old Main Road join Richmond Road turn right into Trafford Road join Hillclimb Road to Monza Road to a designated Taxi Stop and return to Clermont Taxi Rank along the same route. (iii) Clermont to Westmead/Bakery and return From Clermont Taxi Rank along the same route. (iii) Clermont to Westmead/Bakery and return From Clermont Taxi Rank turn right into Clermont Road join Posselt Road join Shepstone Road turn right into Crompton Street turn right into Laught Street turn left into Glenugie Road turn right into Old Main Road join Richmond Road turn right into Laught Street turn left into Glenugie Road turn right into Old Main Road join Richmond Road turn right into Laught Street turn left into Glenugie Road turn right into Old Main Road join Richmond Road turn right into Alexander Road turn left to Malcolm Road turn right into Circuit Road turn right into Clark Road turn left into Alexander Road to a designated Taxi Stop and return along the same route to Clermont Taxi Rank.



Transport Province of KwaZulu-Natal

GAZETTE LGKZNG12-2018-JUL

REGION: ALL

2550	AKUNE SAUN	Province of KwaZulu-Natal		REGION: ALL
12.12	From Cle Stapleton Street,tur join Marke	t to Durban and return ermont Taxi Rank turn right into Cle n Road, turn right into M13 join N3,\ rn left into Aliwal Street,turn left into ket Street,University Avenue turn rig	rmont Road, join Posselt Road,turn left in Western Free Way, turn right into Grey St Pine Street,turn right into Russel Street, ht into Rank No.231 Warwick Avenue an N3 off Ramp and use same route to Cle	treet,turn left into West turn left into Leopold Street, id return with Warwick
12.13	From Cler Cromptor Street into into Lauth	t to Pinetown and return ermont Taxi Rank turn right into Clei n Street,turn right into Union Lane, to Hill Street Taxi Rank ans return w	rmont Road join Posselt Road join Sheps turn left into Glenugie Road join Moodie S vith Hill Street turn left into Moodie Street eet,turn left into shepstone Road join Pos Rank	Street,turn right into Hill join Glenugie Road,turn right
12.14	From Cle Cromptor Richmono Taxi Stop (ii) Clermo From Cle Cromptor Richmono Clermont (iii) Clermo From Cle Cromptor Richmono Richmono	ont to Westmead and return ermont Taxi Rank turn into Clermon n Street,turn right into Laught Stree id Road,turn right into Trafford Road o and return along the same route to to ont to Westmead/Metrofile and Ret ermont Taxi Rank turn right into Clei n Street, turn right into Lauth Street id Road,turn right into Trafford Road t Taxi Rank along the same route. nont to Westmead/bakery and retur ermont Taxi Rank turn right into Clei n Street,turn right into Lauth Street, ad Road,turn right into Lauth Street, d Road,turn right into Alexander Road ad,turn left into Alexander Road to a	urn rmont Road join Posselt Road join Sheps ,turn left into Glenugie Road,turn right int d join Hillclimb Road to Monza to a design	o Old Main Road,join ogany Road a to a designated stone Road,turn right into to Old Main Road join nated Taxi Stop and return to e Road,turn right into to Old Main Road join to Circuit Road,turn right into
12.15	1).PASSE STOPS,V 2)ON THE ENTERIN 3)ON THE 4)ENTRY PERMISS 5)WITHO ROUTE,A PASSEN 6)AT RAN THE DEM 7)RANK F MUNICIP PROVINC 8)THE AL HAS BEE SHOULD DUE TO I THE BOA RETURN 9)THE VE	WHICH SHALL EXCLUDE BUS ST IE INBOUND TRIP TO DURBAN, NO NG THE N3, UNTIL REACHING UN IE TRIP TO MOLWENI WYEBANK, Y OR RANKING ON PRIVATE PRC SION OF THE LANDLORD, A COP DUT HAVING ENTERED INTO AN AS CONTEMPLATED BY SECTION IGERS ON SUCH AGREEMENT M NKS, WHETHER ON-STREET OR MARCATED AREA MAY OCCUPY PERMITS OR LETTERS OF AUTH PAL AREAS, IN PARTICULAR MAJ CIAL DESTINATIONS. LLOCATION OF ANY ROUTE OR EN APPROVED AND ALLOCATED D IT TRANSPIRE THAT THE ROUT IT HAVING BEEN APPROVED BA ARD OR AS RESULT OF AN ERRO JED TO THE BOARD FOR CORRE	D/OR SET DOWN ONLY AT DESIGNAT OPS. O PASSENGERS MAY BE PICKED UPE IVERSITY AVENUE TAXI RANK NO.231 NO PASSENGERS MAY BE SET DOWN OPERTY IS NOT PERMITTED WITHOUT Y OF WHICH MUST BE SUPPLIED TO AGREEMENT WITH OTHER OPERATO N 88(2) OF ACT 2000, THE PICKING UP UST BE SUPPLIED TO THE BOARD. OFF-STREET, ONLY THE TAXIS THAT (THE RANK. EXCESS VEHICLES MUST IORITY MUST BE PRODUCED IN RESP IOR TOWNS AND CITIES AND IN PART PORTION OF ROUTE IS SUBJECT TO IN GOOD FAITH AND THAT SUCH RC E OR PORTION THERE OF WILL, OR H SED ON INCORRECT OR FALSE INFO DR.IN SUCH INSTANCE THE OPERATI	EN ROUTE FROM N UNTIL REACHING M13. THE WRITTEN THE BOARD. RS ON A COMMON OR SETTING OF CAN BE ACCOMADATED IN HOLD ELSEWHERE. PECT OF ALL RANKS IN ICULAR INTER- THE CONDITION THAT IT DUTE WILL BE INVALID IAS CAUSED CONFLICT RMATION SUPPLIED TO NG LICENCE MUST BE

	transport Department: Transport Province of KwaZulu-Natal	GAZETTE LGKZNG12-2018-JUL REGION: ALL
12.16	ROUTE 1A KWA-DABEKA A TO PINETOWN AND RETURN From Kwa- Dabeka A Taxi Rank, passing KK Hostel turn left into North Road, turn Dinkelman Road, turn right into Shepstone road, turn right into Crompton Street, to left into Glenugie Road joining Moodie Street, turn left into Hill Street, into Hill Street Street, turn left into Moodie Street join Glenugie Road turn right into Lauth Street, turn left into Shepstone Road turn right into Dinkelman road turn left into North Ro "A" Taxi Rank	urn right into Union Lane, Turn eet Taxi Rank and return with Hill turn left into Crompton Street,
12.17	ROUTE 3 A KWA-DABEKA D TO PINETOWN From Kwa Dabeka, D Taxi Rank, passing Kwa- Dabeka Clinic turn right into North join Dinkelman Road, turn right into Shepstone Road, turn right into Crompton Str turn left into Glenugie Road join Moodie Street, turn right into Hill Street, into Hill T Street, turn left into Moodie Street join Glenugie road, turn right into Lauth Street, turn left into Shepstone Road, Turn right into Dinkelman road, turn left into 1st ave proceed to Kwa Dabeka "D" Taxi Rank.	eet, turn right into Union Lane, Faxi Rank and return with Hill turn left into Crompton Street,
12.18	ROUTE 4 A KWA-DABEKA D TO DURBAN AND RETURN From Kwa Dabeka D Taxi Rang, passing Kwa-Dabeka clinic turn right into North F join Dinkleman Road, join Otto Volek Road, join Stapleton Road, turn left to M13, right into Grey Street, turn left into West Street, turn left into Aliwal Street, turn left Russel Street, turn left into Leopold Street, turn right into City Market, University A 231 Warwick Avenue and return with Warwick Avenue, turn left into Cannongate F using the same route in the opposite direction and proceed to Kwa Dabeka "D" Ta	join N3, Western Free Way, turn into Pine Street, turn right into avenue, turn right into Rank No. Road along N3 Off Ramp and
12.19	ROUTE 5A KK HOSTEL TO DURBAN AND RETURN From KK Taxi Rank turn left into North Road, turn right into 12th Street join Dinkel join Stapleton Road, turn right into M13 join N3, turn right into Western Freeway, t left into West Street, turn left into Ailwal Street, turn left into Pine Street, turn right Leopold Street, to City Market, University Avenue, turn right into Rank No. 231/ W Warwick Avenue turning left into Cannongate Road along N3 Off Ramp and using KK Hostel Taxi Rank	turn right into Grey Street, turn into Russel Street, turn left into /arwick Avenue and return with
12.20	ROUTE6 A KK HOSTEL TO PINETOWN From KK Rank turn left into North Road, turn right into 12th Street, join Dinkelman Road, turn right into Crompton Street, turn right into Union Lane, turn left into Gler turn left into Hill Street into Hill Street Taxi Rank and return with Hill Street, turn left Glenugie road, turn right into Lauth Street, turn left into Crompton Street, turn left into Dinkelman road, turn right into 1st Avenue, turn left into North Road, turn right	nugie road, join Moodie Street, ft into Moodie Street, join into Shepstone Road, turn right



Department: Transport **Province of KwaZulu-Natal**

GAZETTE

LGKZNG12-2018-JUL

REGION: ALL

12.21 ROUTE 7 A (i) KK HOSTEL TO WESTMEAD/ MOTALA FARM AND RETURN $\dot{\mathsf{F}}$ rom KK Taxi Rank turn left into North Road, turn right into 12th Street, join Dinkelman Road, turn right into Shepstone Road, turn left into Crompton Street, turn right into Lauth Street, turn left into Glenugie Road, turn right into Old Main Road, Richmond Road, turn right into Trafford Street, join Goodwood Road, turn left into Mahogany road to a designated taxi stop and return along the same route to KK Taxi Rank. (ii) KK TO WESTMEAD/ METROFILE AND RETURN From KK Taxi Rank turn left into North Road, turn right into 12th Street join Dinkelman Road, turn right into Shepstone Road, turn right into Crompton Street, turn right into Laught Street, turn left into Glenugie Road, turn right into Old Main Road, Richmond Road, turn right into Trafford Street join Hillclimb Road, to Monza Road to a designated taxi stop, and return along the same route to KK Taxi Rank. (iii) KK TO WESTMEAD/BAKERY AND RETURN From KK Taxi Rank turn left into North Road, turn right into 3rd Avenue join Dinkelman Road, turn right into Shepstone Road, turn right into Crompton Street, turn right into Laught Road, turn left into Glenugie Road, turn right into Old Main Road, Richmond Road, turn right into Alexander Road, turn left into Malcom Road, turn right into Circuit Road, turn right into Clark Road, turn left unto Alexander Road to a designated taxi stop, and return along the same route to KK Taxi Rank. 12.22 ROUTE11.B DURBAN TO PINETOWN AND RETURN From Rank No. 231 taking Cannongate Road Off-Ramp, join N3, to join M13 to join Underwood Road turn into Cavershame turn left into Railway Street turn left into Hill Street and into Hill Street Taxi Rank and return along the same route in reverse

		transport Department: Transport Province of KwaZulu-Natal		GAZETTE LGKZNG12-2018-JUL REGION: ALL
1) A	pplication N	Number: APP0101036	2)	Gazette Number: LGKZNG12-2018-JUL
	Applicant: SE D NO. 55022 Association: WNERS AS	30717084 CLERMONT AND KWADABEKA TAXI	4)	Applicant Address: 106 WESTVILLE ROAD WESTVILLE DURBAN KWA-ZULU NATAL 3629
		nce Holder: NOT APPLICABLE APPLICABLE	6)	Existing Licence Holder Address: NOT APPLICABLE
7) Ty	ype of appli	cation: NEW OPERATING LICENCE	8)	Operating Licence Number: LGKZN1503001018
9) V	ehicle Type	: MINIBUS	10)	1 X 13 (SEATED) + 0 (STANDING)
11) R	egion: DUR	BAN WEST		
12.2	TURN LEF LEFT INTO CROMPTO RIGHT INTO TURN RIG LEFT INTO TURN RIG GOODWO ALONG TH TURN LEF INTO SHEF INTO SHEF INTO SHEF INTO TRA RETURN A RANK TUR RIGHT INT ROAD, TU RIGHT INT TURN RIG AND RETU SHEPSTO LEFT INTO	T INTO HILL STREET INTO HILL STR D MOODIE STREET JOIN GLENUGIE DN STREET TURN LEFT INTO SHEPS TO 1ST AVENUE TURN LEFT INTO NO TEL TO WESTMEAD / MOTAALA FARI GHT INTO 12TH STREET, JOIN DINKE D CROMPTON STREET TURN RIGHT GHT INTO OLD MAIN ROAD, RICHMON DOD ROAD TURN LEFT INTO MAHOG, HE SAME ROUTE TO KK TAXI RANK. T INTO NORTH ROAD TURN RIGHT IN SPSTONE ROAD TURN RIGHT INTO C FT INTO GLENUGIE ROAD TURN RIGH FFORD STREET JOIN HILLCLIMB RO ALONG THE SAME ROUTE TO KK TAXI RN LEFT INTO NORTH ROAD TURN RIGHT INTO SHEPSTONE ROAD TURN RIGHT INTO SHEPSTONE ROAD TURN RIGHT INTO CLARK ROAD TURN LEFT IN GHT INTO CLARK ROAD TURN LEFT IN SHT INTO CLARK ROAD TURN RIGHT INTO CROM	EET TAXI R ROAD TURN TONE ROAD DRTH ROAD M FROM KK LMAN ROAD INTO LAUTH ID ROAD TU ANY ROAD (11) KK TO N NTO 12TH S ROMPTON ST ROMPTON STRE JRN RIGHT TO CLERMO PTON STRE JRN RIGHT	O GLENUGIE ROAD JOIN MOODIE STREET ANK AND RETURN WITH HILL STREET TURN I RIGHT INTO LAUTH STREET TURN LEFT INTO D TURN RIGHT INTO DUNKELMAN ROAD TURN TURN RIGHT INTO AND INTO KK TAXI RANK. TAXI RANK TURN LEFT INTO NORTH ROAD, D TURN RIGHT INTO SHEPSTONE ROAD TURN I STREET TURN LEFT INTO GLENUGIE ROAD JRN RIGHT INTO TRAFFORD STREET JOIN TO A DESIGNATED TAXI STOP AND RETURN WESTMEAD / METROFILE FROM KK TAXI RANK STREET JOIN DINKELMAN ROAD TURN RIGHT STREET TURN RIGHT INTO LAUGHT STREET D MAIN ROAD RICHMOND ROAD TURN RIGHT ZA ROAD TO A DESIGNATED TAXI STOP AND I1) KK TO WESTMEAD / BAKERYFROM KK TAXI 3RD AVENUE JOIN DINKELMAN ROAD TURN IPTON STREET TURN RIGHT INTO LAUGHT NTO OLD MAIN ROAD RICHMOND ROAD TURN IPTON STREET TURN RIGHT INTO LAUGHT NTO OLD MAIN ROAD RICHMOND ROAD TURN I ROAD TURN RIGHT INTO CIRCUIT ROAD NDER ROAD TO A DESIGNATED TAXI STOP K. DNT ROAD JOIN POSSELT ROAD JOIN IET, TURN RIGHT INTO UNION LANE, TURN INTO HILL STREET INTO HILL STREET TAXI MOODIE STREET JOIN GLENUGIE ROAD TURN



Province of KwaZulu-Natal

Transport

GAZETTE

REGION: ALL

12.4 CLERMONT TO WESTMEAD AND RETURN FROM CLERMONT TAXI RANK TURN RIGHT INTO CLERMONT ROAD JOIN POSSELT ROAD SHEPSTONE ROAD, TURN RIGHT INTO CROMPTON STREET TURN RIGHT INTO LAUGHT STREET TURN LEFT INTO GLENUGIE ROAD, TURN LEFT INTO OLD MAIN ROAD, JOIN RICHMOND ROAD, TURN RIGHT INTO TRAFFORD ROAD JOIN GOODWOOD ROAD, TURN LEFT INTO MAHOGANY ROAD A TO A DESIGNATED TAXI STOP AND RETURN ALONG THE SAME ROUTE TO CLERMONT TAXI RANK. (II)CLERMONT TO WESTMEAD/ METROFILE AND RETURN FROM CLERMONT TAXI RANK TURN RIGHT INTO CLERMONT ROAD JOIN POSSELT ROAD JOIN SHEPSTONE ROAD TURN RIGHT INTO CROMPTON STREET TURN RIGHT INTO LAUGHT STREET TURN LEFT INTO GLENUGIE ROAD TURN RIGHT INTO OLD MAIN ROAD JOIN RICHMOND ROAD TURN RIGHT INTO TRAFFORD ROAD JOIN HILLCLIMB ROAD TO MONZA ROAD TO A DESIGNATED TAXI STOP AND RETURN TO CLERMONT TAXI RANK ALONG THE SAME ROUTE. (III) CLERMONT TO WESTMEAD/BAKERY AND RETURN FROM CLERMONT TAXI RANK TURN RIGHT INTO CLERMONT ROAD JOIN POSSELT ROAD JOIN SHEPSTONE ROAD TURN RIGHT INTO CROMPTON STREET TURN RIGHT INTO LAUGHT STREET TURN LEFT INTO GLENUGIE ROAD TURN RIGHT INTO OLD MAIN ROAD JOIN RICHMOND ROAD TURN RIGHT INTO ALEXANDER ROAD TURN LEFT TO MALCOLM ROAD TURN RIGHT INTO CIRCUIT ROAD TURN RIGHT INTO CLARK ROAD TURN LEFT INTO ALEXANDER ROAD TO A DESIGNATED TAXI STOP AND RETURN ALONG THE SAME ROUTE TO CLERMONT TAXI RANK. 12.5 CLERMONT TO DURBAN AND RETURN FROM CLERMONT TAXI RANK TURN RIGHT INTO CLERMONT ROAD, JOIN POSSELT ROAD, TURN LEFT INTO OTTO VOLEK ROAD JOIN STAPLETON ROAD, TURN RIGHT INTO M13 JOIN N3, WESTERN FREE WAY, TURN RIGHT INTO GREY STREET, TURN LEFT INTO WEST STREET, TURN LEFT INTO ALIWAL STREET, TURN LEFT INTO PINE STREET, TURN RIGHT INTO RUSSELL STREET, TURN LEFT INTO LEOPOLD STREET, JOIN MARKET STREET, UNIVERSITY AVENUE TURN RIGHT INTO RANK NO.231 WARWICK AVENUE AND RETURN WITH WARWICK AVENUE, TURN LEFT INTO CANNONGATE ROAD ONTO N3 OFF RAMP AND USE SAME ROUTE TO CLERMONT TAXI RANK. 12.6 KWA-DABEKA A TO PINETOWN AND RETURN FROM KWA-DABEKA A TAXI RANK, PASSING KK HOSTEL TURN LEFT INTO NORTH ROAD, TURN LEFT INTO 3RD AVENUE, JOINING DINKELMAN ROAD, TURN RIGHT INTO SHEPSTONE ROAD, TURN RIGHT INTO CROMPTON STREET, TURN RIGHT INTO UNION LANE, TURN LEFT INTO GLENUGIE ROAD JOINING MOODIE STREET, TURN LEFT INTO HILL STREET, INTO HILL STREET TAXI RANK AND RETURN WITH HILL STREET, TURN LEFT INTO MOODIE STREET JOIN STREET JOIN GLENUGIE ROAD TURN RIGHT INTO LAUTH STREET, TURN LEFT INTO CROMPTON STREET, TURN LEFT INTO SHEPSTONE ROAD TURN RIGHT INTO DINKELMAN ROAD TURN LEFT INTO NORTH ROAD, AND PROCEED TO KWA-DABEKA "A" TAXI RANK. KWA-DABEKA A TO DURBAN AND RETURN FROM KWA-DABEKA A TAXI RANK, PASSING KK HOSTEL 12.7 TURN LEFT INTO NORTH ROAD, TURN RIGHT INTO 3RD AVENUE JOIN DINKELMAN ROAD, JOINING OTTO VOLEK ROAD, JOIN STAPLETON ROAD, JOIN M13, JOIN N3 TURN RIGHT INTO WESTERN FREEWAY, TURN RIGHT INTO GREY STREET TURN LEFT INTO WEST STREET, TURN LEFT INTO ALIWAL STREET, TURN LEFT INTO PINE STREET, TURN RIGHT INTO RUSSEL STREET, TURN LEFT INTO LEOPOLD STREET, TO CITY MARKET, UNIVERSITY AVENUE TURN RIGHT INTO RANK NO. 231 WARWICK AVENUE AND RETURN WITH WARWICK AVENUE TURN LEFT INTO CANNONGATE ROAD ALONG N3 OFF RAMP AND USING THE SAME ROUTE IN THE OPPOSITE DIRECTION AND PROCEED TO KWA-DABEKA "A" TAXI RANK 12.8 KWA-DABEKA D TO PINETOWN AND RETURN FROM KWA-DABEKA D TAXI RANK. PASSING KWA-DABEKA CLINIC TURN RIGHT INTO NORTH ROAD, TURN RIGHT INTO 3RD AVENUE JOIN DINKELMAN ROAD, TURN RIGHT INTO SHEPSTONE ROAD, TURN RIGHT CROMPTON STREET, TURN RIGHT INTO UNION LANE, TURN LEFT INTO GLENUGIE ROAD JOIN MOODIE STREET, TURN RIGHT INTO HILL STREET, INTO HILL TAXI RANK AND RETURN WITH HILL STREET, TURN LEFT INTO MOODIE STREET JOIN GLENUGIE ROAD, TURN RIGHT INTO LAUTH STREET, TURN LEFT INTO CROMPTON STREET, TURN LEFT INTO SHEPTONE ROAD, TURN RIGHT INTO DINKELMAN ROAD, TURN LEFT INTO 1ST AVENUE LEFT INTO NORTH ROAD AND PROCEED TO KWA-DABEKA "D" TAXI RANK 12.9 KWA-DABEKA D TO DURBAN AND RETURNFROM KWA-DABEKA D TAXI RANK, PASSING KWA-DABEKA CLINIC TURN RIGHT INTO NORTH ROAD TURN RIGHT INTO 3RD AVENUE JOIN DINKELMAN ROAD, JOIN OTTO VOLEK ROAD JOIN STAPLETON ROAD, TURN LEFT TO M13 JOIN WESTERN FREE WAY, TURN RIGHT INTO GREY STREET TURN LEFT INTO WEST STREET TURN LEFT INTO ALIWAL STREET TURN LEFT INTO PINE STREET, TURN RIGHT INTO RUSSEL STREET TURN LEFT INTO LEOPOLD STREET TURN RIGHT INTO CITY MARKET UNIVERSITY AVENUE TURN RIGHT INTO RANK NO.231 WARWICK AVENUE AND RETURN WITH WARWICK AVENUE TURN LEFT INTO CANNONGATE ROAD ALONG N3 OFF RAMP AND USING THE SAME ROUTE IN THE OPPOSITE DIRECTION AND PROCEED TO KWA-DABEKA "D" TAXI RANK.

	transport Department: Transport Province of KwaZulu-Natal	GAZETTE LGKZNG12-2018-JUL REGION: ALL
12.10	BKK HOSTEL TO DURBAN FROM KK TAXI RANK TURN LEFT INTO NORTH ROAD TURN RIGHT INTO 12 ROAD OTTO VOLEK ROAD JOIN STAPLETON ROAD TURN RIGHT INTO M13 WESTERN FREEWAY, TURN RIGHT INTO GREY STREET TURN LEFT INTO V INTO ALIWAY STREET TURN LEFT INTO PINE STREET, TURN RIGHT INTO F INTO LEOPOLD STREET, TO CITY MARKET, UNIVERSITY AVENUE TURN RIG WARWICK AVENUE AND RETURN AND RETURN WITH WARWICK AVENUE T CANNONGATE ROAD ALONG N3 OFF RAMP AND USING THE SAME ROUTE HOSTEL TAXI RANK.	JOIN N3 TURN RIGHT INTO WEST STREET TURN LEFT RUSSEL STREET, TURN LEFT GHT INTO RANK NO.231/ TURNING LEFT INTO
12.11	CLERMONT TO DURBAN AND RETURN FROM CLERMONT TAXI RANK TURN ROAD TURN LEFT INTO OTTO VOLEK ROAD JOIN STAPLETON ROAD, TURN WESTERN FREE WAY TURN RIGHT INTO GREY STREET TURN LEFT INTO V INTO ALIWAL STREET TURN LEFT INTO PINE STREET, TURN RIGHT INTO F INTO LEOPOLD, JOIN MARKET STREET, UNIVERSITY AVENUE TURN RIGHT WARWICK AVENUE AND RETURN WITH WARWICK AVENUE TURN LEFT INT N3 OFF RAMP AND USE SAME ROUTE TO CLERMONT TAXI RANK.	N RIGHT INTO M13 JOIN N3, WEST STREET TURN LEFT RUSSEL STREET, TURN LEFT F INTO RANK NO. 231
12.12	CONDITIONS GENERAL CONDITIONS APPLICABLE TO ALL ROUTES: 1).PASSENGERS MAY BE PICKED UP AND/OR SET DOWN ONLY AT DESIGN STOPS, WHICH SHALL EXCLUDE BUS STOPS. 2) ON THE INBOUND TRIP TO DURBAN, NO PASSENGERS MAY BE PICKED ENTERING THE N3, UNTIL REACHING UNIVERSITY AVENUE TAXI RANK NO 3) ON THE TRIP TO MOLWENI WYEBANK, NO PASSENGERS MAY BE SET D 4) ENTRY OR RANKING ON PRIVATE PROPERTY IS NOT PERMITTED WITHO PERMISSION OF THE LANDLORD, A COPY OF WHICH MUST BE SUPPLIED 5) WITHOUT HAVING ENTERED INTO AN AGREEMENT WITH OTHER OPERA ROUTE, AS CONTEMPLATED BY SECTION 88(2) OF ACT 2000, THE PICKING PASSENGERS ON SUCH AGREEMENT MUST BE SUPPLIED TO THE BOARD 6) AT RANKS, WHETHER ON-STREET OR OFF-STREET, ONLY THE TAXIS TH IN THE DEMARCATED AREA MAY OCCUPY THE RANK. EXCESS VEHICLES 7) RANK PERMITS OR LETTERS OF AUTHORITY MUST BE PRODUCED IN RE MUNICIPAL AREAS, IN PARTICULAR MAJOR TOWNS AND CITIES AND IN PA PROVINCIAL DESTINATIONS. 8) THE ALLOCATION OF ANY ROUTE OR PORTION OF ROUTE IS SUBJECT HAS BEEN APPROVED AND ALLOCATED IN GOOD FAITH AND THAT SUCH SHOULD IT TRANSPIRE THAT THE ROUTE OR PORTION THERE OF WILL, C DUE TO IT HAVING BEEN APPROVED BASED ON INCORRECT OR FALSE IN THE BOARD OR AS RESULT OF AN ERROR.IN SUCH INSTANCE THE OPERA RETURNED TO THE BOARD FOR CORRECTION. 9) THE VEHICLE MUST BE COVERED BY MOTOR VEHICLE INSURANCE AS 'LIABILITY INSURANCE.	UPEN ROUTE FROM 231 OWN UNTIL REACHING M13. OUT THE WRITTEN TO THE BOARD. ATORS ON A COMMON S UP OR SETTING OF D. HAT CAN BE ACCOMADATED MUST HOLD ELSEWHERE. ESPECT OF ALL RANKS IN ARTICULAR INTER- TO THE CONDITION THAT IT ROUTE WILL BE INVALID DR HAS CAUSED CONFLICT IFORMATION SUPPLIED TO ATING LICENCE MUST BE
12.13	KWADABEKA D TO DURBAN AND RETURN FROM KWADABEKA D TAXI RANK, PASSING KWADABEKA CLINIC TURN RIG TURN RIGHT INTO 3RD AVENUE, JOIN DINKLEMAN ROAD, JOIN OTTO VOLE ROAD, TURN LEFT TO M13, JOIN N3, WESTERN FREE WAY, TURN RIGHT IN LEFT INTO WEST STREET, TURN LEFT INTO ALIWAL STREET, TURN LEFT I RIGHT INTO RUSSEL STREET, TURN LEFT INTO ALIWAL STREET, TURN LEFT I UNIVERSITY AVENUE, TURN RIGHT INTO RANK NO. 231 WARWICK AVENUE WARWICK AVENUE, TURN LEFT INTO CANNONGATE ROAD ALONG N3 OFF SAME ROUTE IN THE OPPOSITE DIRECTION AND PROCEED TO KWADABE	EK ROAD, JOIN STAPLETON NTO GREY STREET, TURN INTO PINE STREET, TURN RIGHT INTO CITY MARKET, E AND RETURN WITH F RAMP AND USING THE
12.14	KK HOSTEL TO DURBAN AND RETURN FROM KK TAXI RANK TURN LEFT INTO NORTH ROAD, TURN RIGHT INTO 12 DINKELMAN ROAD JOIN OTTO VOLEK ROAD, JOIN STAPLETON ROAD, TUR TURN RIGHT INTO WESTERN FREEWAY, TURN RIGHT INTO GREY STREET STREET, TURN LEFT INTO AILWAL STREET, TURN LEFT INTO PINE STREET STREET, TURN LEFT INTO ALWAL STREET, TO CITY MARKET, UNIVERSI INTO RANK NO. 231/ WARWICK AVENUE AND RETURN WITH WARWICK AVI CANNONGATE ROAD ALONG N3 OFF RAMP AND USING THE SAME ROUTE HOSTEL TAXI RANK.	RN RIGHT INTO M13 JOIN N3, T, TURN LEFT INTO WEST T, TURN RIGHT INTO RUSSEL ITY AVENUE, TURN RIGHT ENUE TURNING LEFT INTO



GAZETTE

LGKZNG12-2018-JUL

REGION: ALL

12.15	FROM KK RANK TURN LEFT INTO NORTH ROAD, TURN RIGHT INTO 12TH STREET, JOIN DINKELMAN ROAD, TURN RIGHT INTO SHEPSTONE ROAD, TURN RIGHT INTO CROMPTON STREET, TURN RIGHT INTO UNION LANE, TURN LEFT INTO GLENUGIE ROAD, JOIN MOODIE STREET, TURN LEFT INTO HILL STREET INTO HILL STREET TAXI RANK AND RETURN WITH HILL STREET, TURN LEFT INTO MOODIE STREET, JOIN GLENUGIE ROAD, TURN RIGHT INTO LAUTH STREET, TURN LEFT INTO CROMPTON STREET, TURN LEFT INTO SHEPSTONE ROAD, TURN RIGHT INTO DINKELMAN ROAD, TURN RIGHT INTO 1ST AVENUE, TURN LEFT INTO NORTH ROAD, TURN RIGHT INTO AND INTO KK TAXI RANK.
12.16	FROM RANK NO. 231 TAKING CANNONGATE ROAD OFF-RAMP, JOIN N3, TO JOIN M13 TO JOIN UNDERWOOD ROAD TURN INTO CAVERSHAME TURN LEFT INTO RAILWAY STREET TURN LEFT INTO HILL STREET AND INTO HILL STREET TAXI RANK AND RETURN ALONG THE SAME ROUTE IN REVERSE
12.17	FROM KWA-DABEKA A TAXI RANK, PASSING KK HOSTEL TURN LEFT INTO NORTH ROAD, TURN RIGHT INTO 3RD AVENUE JOIN DINKELMAN ROAD, JOINING OTTO VOLEK ROAD, JOIN STAPLETON ROAD, JOIN M13, JOIN N3 TURN RIGHT INTO WESTERN FREEWAY, TURN RIGHT INTO GREY STREET TURN LEFT INTO WEST STREET, TURN LEFT INTO ALIWAL STREET, TURN LEFT INTO PINE STREET, TURN RIGHT INTO RUSSEL STREET, TURN LEFT INTO LEOPOLD STREET, TO CITY MARKET, UNIVERSITY AVENUE TURN RIGHT INTO RANK NO. 231 WARWICK AVENUE AND RETURN WITH WARWICK AVENUE TURN LEFT INTO CANNONGATE ROAD ALONG N3 OFF RAMP AND USING THE SAME ROUTE IN THE OPPOSITE DIRECTION AND PROCEED TO KWA-DABEKA "A" TAXI RANK.
12.18	CLERMONT TO PINETOWN AND RETURN. 9.A. FROM CLERMONT TAXI RANK TURN RIGHT INTO CLERMONT ROAD JOIN POSSELT ROAD JOIN SHEPSTONE ROAD, TURN RIGHT INTO CROMPTON STREET, TURN RIGHT INTO UNION LANE, TURN LEFT INTO GLENUGIE ROAD JOIN MOODIE STREET, TURN RIGHT INTO HILL STREET INTO HILL STREET TAXI RANK.
	RETURN. FROM HILL STREET TURN LEFT INTO MOODIE STREET JOIN GLENUGIE ROAD, TURN RIGHT INTO
	LAUTH STREET, TURN LEFT INTO CROMPTON STREET, TURN LEFT INTO SHEPSTONE ROAD JOIN POSSELT ROAD JOIN CLERMONT ROAD TURN RIGHT INTO NORTH ROAD TO CLERMONT TAXI RANK.
12.19	CLERMONT TO WESTMEAD
	FROM CLERMONT TAXI RANK TURN INTO CLERMONT ROAD JOIN POSSELT ROAD JOIN SHEPSTONE ROAD, TURN RIGHT INTO CROMPTON STREET, TURN RIGHT INTO LAUGHT STREET, TURN LEFT INTO GLENUGIE ROAD, TURN LEFT INTO OLD MAIN ROAD, JOIN RICHMOND ROAD, TURN RIGHT INTO TRAFFORD ROAD JOIN GOODWOOD ROAD, TURN LEFT INTO MAHOGANY ROAD A TO A DESIGNATED TAXI STOP AND RETURN ALONG THE SAME ROUTE TO CLERMONT TAXI RANK.
	FROM CLERMONT TAXI RANK TURN RIGHT INTO CLERMONT ROAD JOIN POSSELT ROAD JOIN SHEPSTONE ROAD, TURN RIGHT INTO CROMPTON STREET, TURN RIGHT INTO LAUTH STREET, TURN LEFT INTO GLENUGIE ROAD, TURN RIGHT INTO OLD MAIN ROAD JOIN RICHMOND ROAD, TURN RIGHT INTO TRAFFORD ROAD JOIN HILLCLIMB ROAD TO MONZA TO A DESIGNATED TAXI STOP AND RETURN TO CLERMONT TAXI RANK ALONG THE SAME ROUTE.
	FROM CLERMONT TAXI RANK TURN RIGHT INTO CLERMONT ROAD JOIN POSSELT ROAD SHEPSTONE ROAD, TURN RIGHT INTO CROMPTON STREET, TURN RIGHT INTO LAUTH STREET, TURN LEFT INTO GLENUGIE ROAD TURN RIGHT INTO OLD MAIN ROAD JOIN RICHMOND ROAD, TURN RIGHT INTO ALEXANDER ROAD, TURN LEFT TO MALCOLM ROAD, TURN RIGHT INTO CIRCUIT ROAD, TURN RIGHT INTO CLARK ROAD, TURN LEFT INTO ALEXANDER ROAD TO A DESIGNATED TAXI STOP AND RETURN ALONG THE SAME ROUTE TO CLERMONT TAXI RANK.
12.20	FROM KWADABEKA A TAXI RANK, PASSING KK HOSTEL TURN LEFT INTO NORTH ROAD, TURN LEFT INTO 3RD AVENUE JOINING DINKELMAN ROAD, TURN RIGHT INTO SHEPSTONE ROAD, TURN RIGHT INTO CROMPTON STREET, TURN RIGHT INTO UNION LANE, TURN LEFT INTO GLENUGIE ROAD JOINING MOODIE STREET, TURN LEFT INTO HILL STREET, INTO HILL STREET TAXI RANK AND RETURN WITH HILL STREET, TURN LEFT INTO MOODIE STREET JOIN GLENUGIE ROAD TURN RIGHT INTO LAUTH STREET, TURN LEFT INTO CROMPTON STREET, TURN LEFT INTO SHEPSTONE ROAD TURN RIGHT INTO DINKELMAN ROAD TURN LEFT INTO NORTH ROAD, AND PROCEED TO KWA-DABEKA A TAXI RANK.



Department: Transport **Province of KwaZulu-Natal** GAZETTE LGKZNG12-2018-JUL

REGION: ALL

12.21	FROM KWA DABEKA, D TAXI RANK, PASSING KWA- DABEKA CLINIC TURN RIGHT INTO NORTH ROAD, TURN RIGHT INTO 3RD AVENUE JOIN DINKELMAN ROAD, TURN RIGHT INTO SHEPSTONE ROAD, TURN RIGHT INTO CROMPTON STREET, TURN RIGHT INTO UNION LANE, TURN LEFT INTO GLENUGIE ROAD JOIN MOODIE STREET, TURN RIGHT INTO HILL STREET, INTO HILL TAXI RANK AND RETURN WITH HILL STREET, TURN LEFT INTO MOODIE STREET JOIN GLENUGIE ROAD, TURN RIGHT INTO LAUTH STREET, TURN LEFT INTO CROMPTON STREET, TURN LEFT INTO SHEPSTONE ROAD, TURN RIGHT INTO DINKELMAN ROAD, TURN LEFT INTO 1ST AVENUE, LEFT INTO NORTH ROAD AND PROCEED TO KWA DABEKA "D" TAXI RANK.
12.22	FROM KK TAXI RANK TURN LEFT INTO NORTH ROAD, TURN RIGHT INTO 12TH STREET, JOIN DINKELMAN ROAD, TURN RIGHT INTO SHEPSTONE ROAD, TURN LEFT INTO CROMPTON STREET, TURN RIGHT INTO LAUTH STREET, TURN LEFT INTO GLENUGIE ROAD, TURN RIGHT INTO OLD MAIN ROAD, RICHMOND ROAD, TURN RIGHT INTO TRAFFORD STREET, JOIN GOODWOOD ROAD, TURN LEFT INTO MAHOGANY ROAD TO A DESIGNATED TAXI STOP AND RETURN ALONG THE SAME ROUTE TO KK TAXI RANK.
	FROM KK TAXI RANK TURN LEFT INTO NORTH ROAD, TURN RIGHT INTO 12TH STREET JOIN DINKELMAN ROAD, TURN RIGHT INTO SHEPSTONE ROAD, TURN RIGHT INTO CROMPTON STREET, TURN RIGHT INTO LAUGHT STREET, TURN LEFT INTO GLENUGIE ROAD, TURN RIGHT INTO OLD MAIN ROAD, RICHMOND ROAD, TURN RIGHT INTO TRAFFORD STREET JOIN HILLCLIMB ROAD, TO MONZA ROAD TO A DESIGNATED TAXI STOP, AND RETURN ALONG THE SAME ROUTE TO KK TAXI RANK. FROM KK TAXI RANK TURN LEFT INTO NORTH ROAD, TURN RIGHT INTO 3RD AVENUE JOIN DINKELMAN
	ROAD, TURN RIGHT INTO SHEPSTONE ROAD, TURN RIGHT INTO CROMPTON STREET, TURN RIGHT INTO LAUGHT ROAD, TURN LEFT INTO GLENUGIE ROAD, TURN RIGHT INTO OLD MAIN ROAD, RICHMOND ROAD, TURN RIGHT INTO ALEXANDER ROAD, TURN LEFT INTO MALCOM ROAD, TURN RIGHT INTO CIRCUIT ROAD, TURN RIGHT INTO CLARK ROAD, TURN LEFT UNTO ALEXANDER ROAD TO A DESIGNATED TAXI STOP, AND RETURN ALONG THE SAME ROUTE TO KK TAXI RANK.

	transport Department: Transport Province of KwaZ	ulu-Natal		GAZETTE LGKZNG12-2018-JUL REGION: ALL
1)	Application Number: APP01010	41	2)	Gazette Number: LGKZNG12-2018-JUL
3)	Applicant: MP NDLOVU ID NO. 6601095399084 Association: OSIZWENI TAXI A	SSOCIATION	4)	Applicant Address: P.O BOX 50130 OSIZWENI 2952
5)	Existing Licence Holder: JE KU ID NO. 5007035649086	NENE	6)	Existing Licence Holder Address: P O BOX 50130 OSIZWENI KWAZULU NATAL 2953
7)	Type of application: NORMAL T	RANSFER	8)	Operating Licence Number: LGKZN0103001001
9)	Vehicle Type: MINIBUS		10)	1 X 15 (SEATED) + 0 (STANDING)
11)	Region: AMAJUBA			
12.1 FROM SECTION C OSIZWENI (BOB?S SHOPPING COMPLEX).ROUTES"(A) TURN LEFT TO KHUZANI SHOPPING COMPLEX ON THE INTERSECTION TURN LEFT TO MSOMI, PROCEED AND TURN RIGHT TO MAKHANYA ROAD, PROCEED TILL INTERSECTION AND TURN RIGHT TO FIVE STAR SHOPPING CENTRE, TURN LEFT TO XOLANI HIGH SCHOOL ROAD, PROCEED TILL INTERSECTION AND TURN RIGHT TO EMPOMPINI CENTRE THEN TURN LEFT TO (R34) NEWCASTLE ROAD.""(B) TURN RIGHT TO LONG HOMES AREA, PROCEED AND TURN LEFT TO TOP RANK, PROCEED UNTIL VALLEY CAFÉ INTERSECTION AND TURN RIGHT TO POLICE STATION ROAD AND ON THE INTERSECTION TURN LEFT TO WARD SIX, ZAMAZAMA, PROCEED TILL MAKHASANA INTERSECTION AND TURN RIGHT, PROCEED AND TURN LEFT TO EMPOMPINI, TURN LEFT TO (R34) NEWCASTLE ROAD.(C) PROCEED TO OSIZWENI HIGH SCHOOL TURN LEFT AND TURN RIGHT TO TOP RANK, PROCEED TILL VALLEY CAFÉ INTERSECTION, PROCEED TILL EGAGASINI GENERAL DEALER, PHUMLA MQASHI GENERAL DEALER, MAKHASANA GENERAL DEALER, PROCEED AND TURN LEFT TO EMPOMPINI AREA AND TURN LEFT TO (R34) NEWCASTLE ROAD."TO NEWCASTLE."A) PROCEED FROM MATHUKUSA INTERSECTION WITH (R34) NEWCASTLE ROAD. TO NEWCASTLE."A) PROCEED FROM MATHUKUSA INTERSECTION WITH (R34) NEWCASTLE ROAD AND TO NEWCASTLE TERMINUS AND RETURN.""B) PROCEED FROM MATHUKUSA INTERSECTION WITH (R34) NEWCASTLE TO KIRKLAND STREET TURN RIGHT TO VOORTREKKER ROAD AND TO NEWCASTLE TERMINUS AND RETURN.""B) PROCEED FROM MATHUKUSA INTERSECTION WITH (R34) NEWCASTLE ROAD TILL INTERSECTION TURN RIGHT TO N11 (NATIONAL ROAD) AND PROCEED TILL THE LEFT OFF-RAMP TO ALBERT WESSEL DRIVE AND PROCEED TO THE THIRD INTERSECTION AND TURN RIGHT TO LADYSMITH ROAD, ALLEN STREET AND TURN RIGHT TO LADYSMITH ROAD, ALLEN STREET AND TURN RIGHT TO N11 (NATIONAL ROAD) AND PROCEED TILL THE LEFT OFF-RAMP TO ALBERT WESSEL DRIVE AND PROCEED TO THE THIRD INTERSECTION AND TURN RIGHT TO LADYSMITH ROAD, ALLEN STREET AND TURN LEFT TO EITHER MURCHISON OR KIRKLAND STREET, TURN RIGHT TO VOORTREKKER ROAD TURN				

		transport Department: Transport Province of KwaZulu-Natal		GAZETTE LGKZNG12-2018-JUL REGION: ALL
1)	Application N	Number: APP0101045	2)	Gazette Number: LGKZNG12-2018-JUL
3)	ID NO. 79020	BR NGOBESE 31142086 NQUTHU DISTRICT PIONEERS TAXI	4)	Applicant Address: P.O BOX 436 NQUTHU 3135
5)	Existing Lice ID NO. 78011	nce Holder: CB NGOBESE 55392081	6)	Existing Licence Holder Address: P.O. BOX 228 NQUTHU KWAZULU-NATAL KWA-ZULU NATAL 3135
7)	Type of appli OPERATING	cation: DECEASED TRANSFER AND NEW LICENCE	8)	Operating Licence Number: LKNKZN0121542
9)	Vehicle Type	: MINIBUS	10)	1 X 15 (SEATED) + 0 (STANDING)
11) 12.1				
	ROUTE 1. FROM NQUTHU TO JOHHANNESBURG FROM NQUTHU TAXI RANK R66 PROCEED TO MNYANDU CROSSING TURN LEFT TO R33/R68 BYPASS DUNDEE ALONG VICTORIA STREET,INTO KAREL LANDMAN,JOINING R68,RIGHT INTO AND LONG N11,BY PASS NEWCASTLE AND PROCEEDING THROUGH vOLKRUST ALONG JOUBERT STREET INTO DAN PIENAAR STREET (R543) INTO AND ALONG r23 TO sTANDERTON,PASSING THROUGH STANDERTON,ALONG BOTHA STREET,LOMBARD STREET,KROG STREET INTO R23 BY PASSING GREYLINGSTAD AND BALFOUR TOWARDS HEIDELBERG,TURN RIGHT INTO N3,PROCEED DIRECT TO VOSLOORUS TAXI RANK AND PROCEED INTO AND ALONG N17 TO GERMISTON TAXI RANK,OFF LOADING ONLY AND PROCEED DIRECT TO M2 INTO AND ALONG N12,PEASE ROAD TO BARA CITY TAXI RANK AND RETURN TO NQUTHU ALONG THE FORWARD ROUTE IN REVERSE.			
12.2	ALTERNA From Nqut	ROUTE 2. ALTERNATIVE ROUTE From Nquthu Taxi Rank into R34 to Bloodriver,bypassing Utrecht,right into N11 and Proceed as in Route 1 above		
12.3	FROM NG From Nqui passing th R102,pass Umngeni F into Leopo Taxi Rank	ROUTE 3 FROM NQUTHU TO DURBAN From Nquthu Taxi Rank into and along R68 to Babanango,right into R34,passing through Melmoth,right into R66 passing through Eshowe,proceedalong R66,right into R102 to Ngingindlovu and proceed to stanger along R102,passing through Stanger and to N2,right into R1020/N2 and proceed direct to Durban into R102 into Umngeni Road (R102) setting down at Durban Station and proceed along Umngeni Road into Soldiers Way,right into Leopold Street,left into Market Street,right into Smith Street,right into warwick Avenue,into University Avenue Taxi Rank and return along Warwick Avenue,right into Alice Street,left into Albert Street,right into Umngeni Road and return to Nquthu along the forward route in reverse.		
12.4	FROM NG	FROM NQUTHU TO EMPANGENI From Nquthu Taxi Rank along the same route as in 3above,up to Nkwalini along R66 at Kwalini turn left into and along R34,which becomes Main Road and procced direct to Empangeni Taxi Rank and return the forward route in		
12.5	FROM NG From Nqui Taxi rank a CONDITIC 1.The pick must be o between dated 200 2.The rout	 ROUTE 29 FROM NQUTHU TO DUNDEE From Nquthu Taxi Rank,into P36/2 into R68,left into R33 into Victoria Street,right into Smith Street into Dundee Taxi rank and return to Nquthu along the forward route in reverse. CONDITIONS/RESTRICTIONS 1.The picking up and setting down of passengers on this route must be conducted strictly and in accondance with agreement between Nquthu Taxi Association and Dundee Taxi Association dated 2006.01.03. 2.The route may only be allocated to those members and vehicle for which specifically application have been made and approved 		

		transport Department: Transport Province of KwaZulu-Natal	GAZETTE LGKZNG12-2018-JUL REGION: ALL
12.6		QUTHU TO NONDWENI	
		thu Taxi rank to Nondweni Taxi Rank along Main Road (P36-2 and return a nicking up and setting down passengers en route.	liong the forward route in
12.7	ROUTE 27 FROM NC	7 DNDWENI TO VRYHEID	
	R17, turn I	dweni into along P63-2,left into R48(P59-4) and proceed to Mondlo - Vryhe left into R34 and proceed into and along East Street,left into Church Street and return along forward route in reserve.	
12.8	ROUTE 30 FROM NG	0 QUTHU TO ULUNDI	
	P432 dow	thu Taxi Rank to Ulundi Taxi Rank proceed along R68 to Babanango along in to a T-Junction from Vryheid to Melmoth (R34) right into and R34,left into and return with some passengers along the forward route in reserve.	R68,turn left to Gravel Road and along R66 into Ulundi
12.9	ROUTE 3 ⁷ FROM NG	1. QUTHU TO LADYSMITH	
	Victoria St N11-2 to L along the f CONDITIC	thu Taxi Rank,into and along P36/1 (R68),left into R33 to Dundee,passing t treet,into Karel Landman Street,joining R68 and proceed along R68,bypass _adysmith.At the first Robot,turn left into Illing Road,and proceeds to Illing R forwards route in reverse. DNS/RESTRICTIONS g up setting down of passengers enroute between Nquthu and Ladysmith.	sing Glencoe.left into along
12.10	ROUTE 32		
	From Nqui via which I becoming Pietermari	thu Taxi Rank proceed as per route 31 to Ladysmith. Upon entering lad to I becomes R33/R68 via Glencoe R1ysmith turn left at the first traffic light into P544,into R103 bypassing Colenso into N3 and proceed direct to Pieterma itzburg left into the church street offramp,right into Church Street and proce hurch Street and return along the forward route in reverse.	o and along R44 into P325 aritzburg.Entering
12.11	ROUTE 28 FROM NG	8 QUTHU TO QHUDENI	
		thu Taxi Rank into and along R68 and and turn right into P16/3 to P32 Kwa with along the foward route in reverse.	aBaloyi Qhudeni and return
12.12	ROUTE 16 FROM SIE	6 BONGILE L1993 SUB RANK TO R68	
	1	ongile along L1993 into R68 and proceed into Nquthu Taxi rank and return.	
12.13		7 ABULULWANE TO NQUTHU pululwane Sub Taxi Rank into and along D1297 into R68 and proceed to No	uthu Taxi rank and return.
12.14	From Nqui proceed to	QUTU TO NEWCASLE thu Taxi rank into and along into and along P54 to blood River,into R34(p4 o Newcastle,into Allen Street at the last robot turn left and right to Newcastle forward route in reverse.	

	transport Department: Transport Province of KwaZulu-Natal	GAZETTE LGKZNG12-2018-JUL REGION: ALL
12.15	ROUTE 6. FROM NQUTHU TO EMONDLO	
	From Nquthu to Emondlo Taxi rank along P54,turn off at Masondo Crossing wild dropping off en route and return along the forward route in reverse.	hich becomes R9 picking up and
12.16	ROUTE 7. FROM NQUTHU TO VRYHEID	
	From Nquthu into and along P54,turn off at Masondo Crossing which becomes Mondlo/Gobinsimbi which becomes r14 and proceed to juction of Vryheid and R43 and proceed to Utrecht Street in Vryheid.at the first robot,turn right and sh return along the forward route in reverse.	Melmoth Roads which becomes
	RESTRICTIONS: RESTRICTED FROM PICKING UP OR SETTING DOWN AT MONDLO EITHE	ER WAY.
12.17	ROUTE 10 FROM ZICOLE TO NQUTHU	
	From KwaMbatha Trading Store into and along D1347,right into P54 and proce along the forward route in reverse.	eed to Nquthu Taxi rank and return
12.18	ROUTE 11 FROM St.AUGUSTINE'S TO NQUTHU	
	From Augustine's School into and along D1361,right into R68 and proceed to N the forward route in reserve.	Nquthu Taxi Rank and return along
12.19	ROUTE 12 FROM SILUTSHANA TO NQUTHU	
	From Silutshana Sub rank into and along R68 to Nquthu Taxi rank and return a	along the forward route in reserve
12.20	ROUTE 13 FROM HLATHI DAM TO NQUTHU	
	From Hlathi Dam Sub Rank into and along R68 to Nquthu Taxi rank and return	along the forward route in reserve.
12.21	ROUTE 14 FROM ISANDLWANA TO NQUTHU	
	From Isandlwana Sub Rank into and along P58,turn left into R68 and proceed along the forward route in reverse.	to Nquthu Taxi rank and return
12.22	ROUTE 8. FROM NQUTHU TO NKANDLA From Nquthu Taxi Rank into and along R68 to Fortlouis,into and along P50-3 s return along the forward route in reverse.	straight to Nkandla Taxi Rank and
12.23	ROUTE 15 FROM NCEPHENI TO NQUTHU	
	From Ncepheni Sub Taxi rank into and along P58,turn into R68 and proceed to the forward route in reserve.	o Nquthu Taxi rank and return along
12.24	ROUTE 17 FROM MABULULWANE TO NQUTHU From Mabululwane Sub Taxi Rank into and along D1297 into R68 and proceed	d to Nquthu Taxi Rank and return.



transport
Department:

Transport Province of KwaZulu-Natal GAZETTE LGKZNG12-2018-JUL

REGION: ALL

12.25	ROUTE 18. From Hlazakazi to Nquthu From Hlazakazi Sub Taxi Rank into and along D1362, into R68 and proceed to Nquthu Taxi Rank and return.
12.26	ROUTE 19. From Mbokodweni to Nquthu From Mbokodwe to Nquthu into and along L1992, into R68 proceed to Nquthu Taxi Rank and return.
12.27	ROUTE 20. From Grace Sub Rank into and along P53 to Nquthu Taxi Rank and return.
12.28	ROUTE 21. From Grace Sub Rank to Nzimande Mine, into and along P54, into R34, right into P251 and proceed to Nzimande Mine and return.
12.29	ROUTE 21. From Grace Sub Rank to Nzimande Mine, into and along P54, into R34, right into P251 and proceed to Nzimande Mine and return.
12.30	ROUTE 22. From Grace Sub Rank to Mondlo along P411 and return.
12.31	ROUTE 23. From Grace Sub Rank to Dundee, into and along P54, left into and along P34-2, into P33 into Victoria Street, right into Smith Street, into the Dundee Taxi Rank and return.
12.32	ROUTE 24. From Grace Sub Rank to Vryheid, into and along P54, right into and along P34-2, into Kerk –Church Street, to the Vryheid Taxi Rank and return,
12.33	ROUTE 25. From Grace Sub Rank to Kingsley, into and along P54 to Bloodriver, left into P34-2, into P33, left into Kingsley, into an approved Taxi Rank and return.
12.34	ROUTE 26. From Grace Sub Taxi Rank to Utrecht, into and along P54, into R34 (P41), and proceed to Utrecht, left into Utrecht Taxi Rank and return.

		transport Department: Transport Province of KwaZulu-Natal	GAZETTE LGKZNG12-2018-JUL REGION: ALL
12.35	ROUTE 00 CONDITIC) DNS/RESTRICTIONS	
	1. Passeno Bus Stops	gers may be picked up and / or set down only designated Taxi Ranks or Tax	ki Stops, which shall exclude
	2. On the in Johannest destination	nbound trip to Durban, Pietermaritzburg, Empangeni, Newcastle, Vryheid, E burg no passengers may be picked up enroute from leaving the magisterial on rank.	Dundee, Ladysmith, and of Nquthu until reaching the
	3. On the r	return trip to Nquthu, no passengers may be set down until reaching the Ma	gisterial District of Nquthu.
		ranking on private property is not permitted without the written n of the landlord, a copy of which must be supplied to the Board before uplift	ing the operating licence
	Section 88	having entered into an agreement with the other operators on a common ro (2) (b) of Act 22 of 2000, picking up or setting down of passengers on such ch agreement must be supplied to the Board.	
		s, whether on-street or off-street, only the taxis that can be accommodated in e rank, excess vehicles must hold elsewhere at designated holding arrears.	n the demarcated area may
	7. Rank pe arrears, in	ermits or letters of authority must be produced when uplifting, in respect of a particular major towns and cities and in particular in respect of inter-province	all ranks in Municipal ial destinations.
	8. The veh	icle must be covered by motor vehicle insurance as well as personal liability	/ insurance.
	allocated in caused con	cation of any route or portion of he route is subject to the condition that has n good faith and such route will be invalid should it transpire that the route o nflict due to it having been approved based on incorrect or false information an error. In such instance the operating licence must be returned to the Boa	r portion thereof will, or has supplied to the Board, or as
12.36	ROUTE 0	SERVICE	
	FROM NQ	UTHU TAXI RANK TO POINT WITHIN THE PROVINCE OF KZN ONLY. N DOWN OF PASSENGERS EN ROUTE.	NO PICKING UP OR

			transport Department: Transport Province of KwaZulu-Natal			GAZETTE LGKZNG12-2018-JUL REGION: ALL
1)	Ар	plication N	Number: APP0101048	2)	Gazette Number: LGP	KZNG12-2018-JUL
3)	ID	plicant: V NO. 76030 sociation:		4)	Applicant Address: 1219 KINGDOM ROAI LOT 38 WESTRICH NEWLANDS WEST KWA ZULU NATAL	D
					4037	
5)			ence Holder: NOT APPLICABLE APPLICABLE	6)	Existing Licence Hole NOT APPLICABLE	der Address:
7)	Ту	pe of appli	ication: NEW OPERATING LICENCE	8)	Operating Licence N	umber: NOTAVAILABLE
9)	Ve	hicle Type	: MINIBUS	10)	1 X 15 (SEATED) + 0	(STANDING)
11)	Re	gion: GRE	ATER NORTH			
12.1		LEOPOLD	TIVELY DEDIERS WAY TAXI RANK, RIGHT INTO FIEL D STREET, INTO CANNONGATE ROAD, INTO P TO THE N2, ALONG THE N2, LEFT INTO IN TO INANDA HIGHWAY AND CONTINUE AS F	D THE	N3, WESTBOUND, ALC A ROAD OFF RAMP, LE	ONG THE N3, INTO THE EFT INTO INANDA ROAD
12.2	2	RETURN.				
		7.1. DURE	AN TO LINDELANI FROM CANONGATE RO	AD / V	VARWICK AVENUE TAX	XI RANK.
		ALBERT S SEA COW WEST DR	ITO ETNA LANE, LEFT INTO WARWICK AVE STREET, INTO UMGENI ROAD, ALONG UMG / LAKE ROAD, INTO INANDA ROAD (M21), IN IVE, ALONG NEWLANDS WEST DRIVE, RIG S WAY AND PROCEED TO LINDELANI USING DN.	GENI Á NTO IN GHT IN	OAD, INTO NORTH CC NANDA HIGHWAY, LEF TO CASTLEHILL DRIVI	DAST ROAD, LEFT INTO T INTO NEWLANDS E, LEFT INTO NEWLANDS
		7.2 ALTE	RNATIVELY.			
		CASTLEH	ROAD (M21), LEFT INTO BRIADALE DRIVE, IILL DRIVE, RIGHT INTO NEWLANDS EXPRE ES 1.1, 1.2 OR 1.3 IN REVERSE.			



transport

Department: Transport **Province of KwaZulu-Natal** GAZETTE LGKZNG12-2018-JUL REGION: ALL

12.3 LINDELANI TO DURBAN.

1.1 FROM AN INFORMAL RANK (KWANDLANZI), LINDELANI ON NEW ROAD, ALONG NEW ROAD, LEFT INTO VXAMU AVENUE, OR, (RIGHT INTO DUKUZA STREET, LEFT INTO STREET NO.106604), RIGHT INTO STREET NO.106487, ALONG STREET NO.106487, TURN RIGHT INTO STREET NO.106585, INTO STREET NO.106583, RIGHT INTO INGCEBO DRIVE, LEFT INTO NEWLANDS EXPRESS WAY, RIGHT INTO KHANGELA STREET, ALONG KHANGELA STREET, RIGHT INTO NEWLANDS EXPRESS WAY, LEFT INTO CASTLEHILL DRIVE, LEFT INTO HILLDALE DRIVE, RIGHT INTO BRIARDALE DRIVE, RIGHT INTO INANDA ROAD (M21).

1.2 FROM AN INFORMAL RANK (KWANDLANZI), LINDELANI ON NEW ROAD, ALONG NEW ROAD, LEFT INTO NEWLANDS EXPRESS WAY, TURN RIGHT INTO AN UNNAMED ROAD TO THE QUARRY, ALONG THIS ROAD PASSING THE ROAD TO EMOLWENI CEMETRY, CONTINUE UNTIL THE QUARRY AND RETURN ALONG THE SAME ROUTE TO NEWLANDS EXPRESS WAY, TURN RIGHT INTO NEWLANDS EXPRESS WAY, TURN RIGHT INTO DUKUZA ROAD, TURN RIGHT INTO NEWLANDS EXPRESS WAY, LEFT INTO KHANGELA STREET, ALONG KHANGELA STREET, RIGHT INTO NEWLANDS EXPRESS WAY, LEFT INTO CASTLEHILL DRIVE, LEFT INTO HILLDALE DRIVE, RIGHT INTO BRIARDALE DRIVE, RIGHT INTO INANDA ROAD (M21).

1.3 FROM AN INFORMAL TAXI RANK ON DUKUZA STREET LINDELANI NEAR NEWLANDS EXPRESS WAY (DIRT ROAD), ALONG DUKUZA STREET, INTO VXAMU AVENUE, RIGHT INTO STREET NO.106487. ALONG STREET NO.106487, TURN RIGHT INTO STREET NO.106585, INTO STREET NO.106583, RIGHT INTO INGCEBO DRIVE, LEFT INTO NEWLANDS EXPRESS WAY, RIGHT INTO KHANGELA STREET, ALONG KHANGELA STREET, RIGHT INTO NEWLANDS EXPRESS WAY, LEFT INTO CASTLEHILL DRIVE, LEFT INTO HILLDALE DRIVE, RIGHT INTO BRIARDALE DRIVE, RIGHT INTO INANDA ROAD (M21).

N.B. ALL THE ROUTES BELOW ORIGINATE FROM THE ABOVE STARTING POINTS.

ALTERNATE ROUTE: 1.4 FORWARD ROUTE INANDA ROAD (M21), INTO INANDA HIGHWAY, BACK INTO INANDA ROAD (M21), INTO SEA COW LAKE ROAD, RIGHT INTO NORTH COAST ROAD, INTO UMGENI ROAD (R102), INTO SOLDIERS WAY, RIGHT INTO PINE STREET INTO FIELD STREET AND PROCEED TO SOLDIERS WAY TAXI RANK, OR FIELD STREET, LEFT INTO LEOPOLD STREET, RIGHT INTO WARWICK AVENUE, LEFT INTO ETNA LANE PROCEEDING TO WARWICK AVENUE/CANONGATE ROAD TAXI RANK.

1.5 FROM INANDA ROAD (M21), INTO INANDA HIGHWAY, BACK INTO INANDA ROAD (M21), RIGHT INTO AN ON-RAMP TO THE N2, LEFT INTO NEW UMGENI ROAD (M19), ALONG M19, RIGHT INTO ALPINE ROAD (M10), INTO BRICKFIELD ROAD, RIGHT INTO RANDLES ROAD, LEFT INTO AN ON-RAMP.



transport
Department:

GAZETTE

LGKZNG12-2018-JUL

Transport Province of KwaZulu-Natal

REGION: ALL

12.4	FROM AN INFORMAL RANK (KWANDLANZI) ON NEW ROAD, ALONG NEW ROAD, LEFT INTO VXAMU AVENUE, OR, (RIGHT INTO DUKUZA STREET, LEFT INTO STREET NO.106604), RIGHT INTO STREET NO.106487, ALONG STREET NO.106487, TURN RIGHT INTO STREET NO.106685, INTO STREET NO.10633, RIGHT INTO INGCEBO DRIVE, LEFT INTO NEWLANDS EXPRESS WAY, RIGHT INTO KHANGELA STREET, ALONG KHANGELA STREET, RIGHT INTO NEWLANDS EXPRESS WAY, LEFT INTO CASTLEHILL DRIVE, LEFT INTO HILLDALE DRIVE, RIGHT INTO BRIADALE DRIVE, RIGHT INTO INANDA ROAD (M21).FROM AN INFORMAL RANK (KWANDLANZ) J. LINDELANI ON NEW ROAD, ALONG NEW ROAD, LEFT INTO NEWLANDS EXPRESS WAY, TURN RIGHT INTO AN UNNAMED ROAD TO THE QUARRY, ALONG THIS ROAD PASSING THE ROAD TO EMOLWENI CEMETERY, CONTINUE UNTIL THE QUARRY AND RETURN ALONG THE SAME ROUTE TO NEWLANDS EXPRESS WAY, TURN RIGHT INTO NEWLANDS EXPRESS WAY, TURN RIGHT INTO DUKUZA ROAD, TURN RIGHT INTO NEWLANDS EXPRESS WAY, LEFT INTO KHANGELA STREET, ALONG KHANGELA STREET, RIGHT INTO NEWLANDS EXPRESS WAY, LEFT INTO CASTLEHILL DRIVE, LEFT INTO HILLDALE DRIVE, RIGHT INTO NEWLANDS EXPRESS WAY, LEFT INTO CASTLEHILL DRIVE, LEFT INTO HILLDALE DRIVE, RIGHT INTO NEWLANDS EXPRESS WAY, LEFT INTO KHANGELA STREET, ALONG KHANGELA STREET, RIGHT INTO NEWLANDS EXPRESS WAY, LEFT INTO CASTLEHILL DRIVE, LEFT INTO HILLDALE DRIVE, RIGHT INTO NEWLANDS EXPRESS WAY, LEFT INTO CASTLEHILL DRIVE, LEFT INTO HILLDALE DRIVE, RIGHT INTO NEWLANDS EXPRESS WAY, RIGHT INTO STREET NO 106487, ALONG STREET NO 106487, TURN RIGHT INTO STREET NO 106585, INTO STREET NO 106583, RIGHT INTO INGCEBO DRIVE, LEFT INTO NEWLANDS EXPRESS WAY, LEFT INTO CASTLEHILL DRIVE, LEFT INTO HILLDALE DRIVE, RIGHT INTO NEWLANDS EXPRESS WAY, LEFT INTO CASTLEHILL DRIVE, LEFT INTO HILLDALE DRIVE, RIGHT INTO NEWLANDS EXPRESS WAY, LEFT INTO CASTLEHILL DRIVE, LEFT INTO HILLDALE DRIVE, RIGHT INTO NEWLANDS EXPRESS WAY, LEFT INTO CASTLEHILL DRIVE, LEFT INTO HILLDALE DRIVE, RIGHT INTO SOLDIERS, WAY, RIGHT INTO NORTH COAST ROAD, INTO UMGENI ROAD (M21), INTO SEA COWA LAKE ROAD, RIGHT INTO NORTH COAST ROAD, INTO UMGE
12.5	SOLDIERS WAY TAXI RANK, OR ALONG FIELD STREET, LEFT INTO LEOPO. N.B. ALL THE ROUTES BELOW (ROUTES 1-7) ORIGINATE FROM THE ABOVE ROUTES. A, B OR C. FORWARD ROUTE 1A INANDA ROAD (M21), INTO INANDA HIGHWAY, BACK INTO INANDA ROAD (M21) INTO SEA COW LAKE ROAD, RIGHT INTO NORTH COAST ROAD, INTO UMGENI ROAD, INTO SOLDIERS WAY, RIGHT INTO FIELD STREET AND PROCEED TO SOLDIERS WAY TAXI RANK, OR ALONG FIELD STREET, LEFT INTO LEOPOLD STREET, RIGHT INTO WARWICK AVENUE, LEFT INTO ETNA LANE PROCEEDING TO WARWICK AVENUE/CANONGATE ROAD TAXI RANK.
12.6	LINDELANI TO POINT
	FROM INANDA ROAD (M21), INTO INANDA HIGHWAY, BACK INTO INANDA ROAD (M21), INTO SEA COW LAKE ROAD, RIGHT ITNO NORTH COAST ROAD, INTO UMGENI ROAD, LEFT INTO ARGYLE ROAD, RIGHT INTO BRICKHILL ROAD, INTO POINT ROAD, RIGHT INTO BAY TERRACE, RIGHT INTO STANGER STREET, LEFT INTO ORDINANCE ROAD, LEFT INTO SOLDIERS WAY, RIGHT INTO QUEEN STREET, RIGHT INTO FIELD STREET, AND PROCEED TO SOLDIERS WAY TAXI RANK, OR, LEFT INTO LEOPOLD STREET, RIGHT INTO WARWICK AVENUE, LEFT INTO ETNA LANE AND PROCEED TO WARWICK AVENUE/CANONGATE TAXI RANK.
12.7	LINDELANI TO POINT INANDA ROAD (M21), INTO INANDA HIGHWAY, BACK INTO INANDA ROAD (M21), INTO SEA COW LAKE ROAD, RIGHT INTO NORTH COAST ROAD, INTO UMGENI ROAD(R102), LEFT INTO ARGYLE ROAD, RIGHT INTO BRICKHILL ROAD, INTO POINT, INTO POINT ROAD, RIGHT INTO BAY TERRACE, RIGHT INTO STANGER STREET, LEFT INTO ORDNANCE ROAD, LEFT INTO SOLDIERS WAY, RIGHT INTO QUEEN STREET, RIGHT INTO FIELD STREET, AND PROCEED TO SOLDIERS WAY TAXI RANK, OR LEFT INTO LEOPOLD STREET, RIGHT INTO WARWICK AVENUE, LEFT INTO ETNA LANE AND PROCEED TO WARWICK AVENUE/CANONGATE ROAD TAXI RANK.

	transport Department: Transport Province of KwaZulu-Natal	GAZETTE LGKZNG12-2018-JUL REGION: ALL
12.8	LINDELANI TO KWAMASHU STATION – TOWN CENTRE.	
	FROM LINDELANI TAXI RANK ALONG THE ROUTES DETAILED ABOVE WITH NEWLANDS EXPRESS WAY, LEFT INTO MPANGELE ROAD, LEFT INTO MALA PROCEED ALONG MALANDELA ROAD TO KWAMASHU MAIN / MALANDELA I TOWN CENTRE DIRECT AND RETURN ALONG THE SAME ROUTE IN REVER	ANDELA ROAD AND ROAD TAXI RANK AT THE
12.9	DURBAN METRO TO LINDELANI	
	FROM SOLDIERS WAY TAXI RANK, RIGHT INTO FIELD STREET, INTO ALBEF ROAD (R102), INTO NORTH COAST ROAD, LEFT INTO SEA COW LAKE ROAD ALONG INANDA ROAD, INTO INANDA HIGHWAY AND CONTINUE AS PER TH 7.3 ABOVE.	D, INTO INANDA ROAD (21),
12.10	LINDELANI TO PINETOWN.	
	FROM INANDA ROAD (M21), INTO INANDA HIGHWAY, BACK INTO INANDA FON-RAMP TO THE N2, RIGHT INTO UMGENI ROAD (M19), ALONG M19,, TURI ROAD (M32), INTO SHEPSTONE ROAD (M32), OR LEFT INTO CHELSEA AVEN ROAD, RIGHT INTO ST. JOHN'S AVENUE, RIGHT INTO OLD MAIN ROAD, LEF RIGHT INTO HILL STREET AND PROCEED TO THE END POINT DIRECT AND	N RIGHT INTO BLAIR ATHOLL NUE. LEFT INTO ESCOM FT INTO CROMPTON ROAD,
	2.2 ALONG THE ABOVE ROUTES, INTO OLD MAIN ROAD, INTO RICHMOND F ALEXANDER ROAD, LEFT INTO ALBERT STREET, RIGHT INTO MALCOLM RO ROAD, INTO KYALAMI ROAD, RIGHT INTO HILLCLIMB ROAD, LEFT INTO TRA ALEXANDER ROAD, TO THE END POINT ON ALEXANDER ROAD DIRECT AN	DAD, RIGHT INTO CIRCUIT AFFORD ROAD, RIGHT INTO
12.11	LINDELANI TO KWAMASHU STATION -TOWN CENTRE.	
	ALONG THE ROUTES DETAILED ABOVE WITHIN LINDELANI AREA (A, B OR EXPRESS WAY, LEFT INTO MPANGELE ROAD, LEFT INTO MALANDELA ROA MALANDELA ROAD TO KWAMASHU MAIN / MALANDELA ROAD TAXI RANK A DIRECT AND RETURN ALONG THE SAME ROUTE IN REVERSE.	AD AND PROCEED ALONG
12.12	FORWARD INTO DUKUZA STREET, INTO VXAMU DRIVE, RIGHT INTO IHOLBHE DRIVE, I DRIVE, LEFT INTO NTUZUMA ACCESS ROAD, INTO INDUSTRIAL PARK ROA HIGHWAY, RIGHT INTO PARTHENON STREET, LEFT AND PROCEED TO PHO AND RETURN ALONG THE SAME ROUTE IN REVERSE.	D, LEFT INTO PHOENIX
12.13	FORWARD ROUTE 3 INTO DUKUZA STREET, INTO VXAMU DRIVE, RIGHT IN INTO ITHENDELE DRIVE, LEFT INTO NTUZUMA ACCESS ROAD, INTO INDUS ONTO PHOENIX HIGHWAY, RIGHT INTO PARTHENON STREET, LEFT AND P RANK DIRECT AND RETURN ALONG THE SAME ROUTE IN REVERSE.	STRIAL PARK ROAD, LEFT
12.14	LINDELANI TO UMHLANGA	
	ALONG THE ROUTES DESCRIBED IN (A, B OR C) ABOVE, INTO NEWLANDE MPANGELE ROAD, ALONG MPANGELE ROAD, LEFT INTO MALANDELA ROA ROAD, RIGHT INTO THE ON-RAMP TO KWAMASHU HIGHWAY (M25), ALONG RINALDO ROAD, LEFT INTO UMHLANGA ROCKS DRIVE (M12), INTO LIGHTH APPROVED TAXI RANK ON TANAGER WAY.	D, ALONG MALANDELA M25 INTO R102, LEFT INTO
	ALTERNATIVE ROUTE.	
	FROM KWAMASHU HIGHWAY (M25), LEFT INTO THE ON-RAMP TO THE NAT THE N2, LEFT INTO THE OFF-RAMP TO M41, RIGHT ITNO M41, ALONG M41, ROCKS DRIVE OFF-RAMP, TURN LEFT INTO UMHLANGA ROCKS DRIVE, ALC DRIVE, TURN RIGHT INTO LIGHTHOUSE ROAD, LEFT INTO TANAGER WAY POINT ON TANAGER WAY DIRECT AND RETURN ALONG THE SAME ROUTE	LEFT INTO UMHLANGA ONG UMHLANGA ROCKS AND PROCEED TO THE END

PROVINSIALE KOERANT, 19 JULIE 2018



transport

GAZETTE

LGKZNG12-2018-JUL

Transport Province of KwaZulu-Natal

REGION: ALL

12.15	FROM LINDELANI TAXI RANK, ALONG THE ROUTES DESCRIBED IN ABOVE, INTO NEWLANDS EXPRESS WAY, LEFT INTO MPANGELE ROAD, ALONG MPANGELE ROAD, LEFT INTO MALANDELA ROAD, ALONG MALANDELA ROAD, RIGHT INTO THE ON-RAMP TO KWAMASHU HIGHWAY (M25), ALONG M25 INTO R102, LEFT INTO RINALDO ROAD, LEFT INTO UMHLANGA ROCKS DRIVE, ALONG UMHLANGA ROCKS DRIVE (M12), INTO LIGHTHOUSE ROAD, LEFT INTO TANAGER WAY AND PROCEED TO AN APPROVED TAXI RANK ON TANAGER WAY DIRECT AND RETURN ALONG THE SAME ROUTE IN REVERSE ALTERNATE
	KWAMASHU HIGHWAY (M25), LEFT INTO THE ON-RAMP TO THE NATIONAL ROUTE (N2), ALONG THE N2, LEFT INTO THE OFF-RAMP TO M41, RIGHT INTO M41, ALONG M41, LEFT INTO UMHLANGA ROCKS DRIVE OFF-RAMP, TURN LEFT INTO UMHLANGA ROCKS DRIVE, ALONG UMHLANGA ROCKS DRIVE, TURN RIGHT INTO LIGHTHOUSE ROAD, LEFT INTO TANAGER WAY AND PROCEED TO THE APPROVED TAXI RANK ON TANAGER WAY DIRECT AND RETURN ALONG THE SAME ROUTE IN REVERSE.
12.16	LINDELANI TO ISIPINGO
	FROM LINDELANI TAXI RANK, ALONG THE ROUTES WITHIN LINDELANI AS PER 3,4 AND 5 DESCRIBED ABOVE, INTO INANDA ROAD (M21), INTO INANDA HIGHWAY, INTO INANDA ROAD, TURN RIGHT INTO THE N2 ON-RAMP, INTO THE N2, ALONG THE N2, TURN LEFT INTO PROSPECTON/ISIPINGO OFF-RAMP, TURN RIGHT INTO PROSPECTON ROAD (R102), ALONG PROSPECTON ROAD, TURN LEFT INTO OLD SOUTH COAST ROAD AND PROCEED TO THE APPROVED TAXI RANK IN ISIPINGO CENTRAL BUSINESS DISTRICT DIRECT AND RETURN ALONG THE SAME ROUTE IN REVERSE.
12.17	FROM TRENANCE PARK TAXI RANK TO POINT WITHIN THE PROVINCE OF KZN ONLY. NO PICKING UP OR SETTING DOWN OF PASSENGERS EN ROUTE.
12.18	RETURN.
	FROM SOLDIERS WAY TAXI RANK, RIGHT INTO FIELD STREET, INTO ALBERT STREET, INTO UMGENI ROAD (R102), INTO NORTH COAST ROAD, LEFT INTO SEA COW LAKE ROAD, INTO INANDA ROAD (M21), ALONG INANDA ROAD, INTO INANDA HIGHWAY AND CONTINUE AS PER THE RETURN ROUTES IN 1A OR 1C ABOVE.
	ALTERNATIVELY.
	FROM SOLDIERS WAY TAXI RANK, RIGHT INTO FIELD STREET, LEFT INTO LEOPOLD STREET, ALONG LEOPOLD STREET, INTO CANONGATE ROAD, INTO THE N3, WESTBOUND, ALONG THE N3, INTO THE ON-RAMP TO THE N2, ALONG THE N2, LEFT INTO INANDA ROAD OFF-RAMP, LEFT INTO INANDA ROAD (M21), INTO INANDA HIGHWAY AND CONTINUE AS PER ANY OF THE ABOVE ROUTES.
12.19	RETURN.
	7.3 FROM CANONGATE ROAD / WARWICK AVENUE TAXI RANK.
	RIGHT INTO ETNA LANE, LEFT INTO WARWICK AVENUE, RIGHT INTO ALICE STREET, RIGHT INTO ALICE STREET, RIGHT INTO MARKET ROAD, RIGHT INTO LEOPOLD STREET, INTO CANONGATE ROAD, INTO THE WESTERN FREEWAY (N3), INTO THE ON- RAMP TO THE N2, ALONG THE N2, LEFT INTO THE OFF- RAMP TO INANDA ROAD, LEFT INTO INANDA ROAD (M21, INTO INANDA HIGHWAY, AND PROCEED AS PER THE RETURN ROUTE 7.1 AND ALTERNATIVE ROUTE 7.2 ABOVE.

		transport Department: Transport Province of KwaZulu-Natal		GAZETTE LGKZNG12-2018-JUL REGION: ALL
1)	Applica	ation Number: APP0101057	2)	Gazette Number: LGKZNG12-2018-JUL
3)	ID NO.	ant: MN MTHEMBU 9211105425080 ation: BHEKITHEMBA TAXI ASSOCIATION	4)	Applicant Address: 1 MAPLE PLACE ORIENT HILLS ISIPHINGO 4110
5)		g Licence Holder: MV MTHEMBU 6705056167081	6)	Existing Licence Holder Address: P O BOX 24371 ISIPINGO KWAZUILU NATAL KWA-ZULU NATAL 4110
7)	Туре о	f application: NORMAL TRANSFER	8)	Operating Licence Number: LKNKZN016032
9)	Vehicle	Type: NOT AVAILABLE	10)	1 X 15 (SEATED) + 0 (STANDING)
11)	Region	: NINGIZMU 2		
12.2	PRO ISIP RE\ ROI	OM CC – SECTION TAXI RANK INTO SOUTH SPI DCEED TO M.R. 60 AND TURN LEFT INTO AND / INGO OR PROSPECTON AS PER ROUTES 6.1 (/ERSE. JTE 2 DM AA SECTION TAXI RANK INTO DINIZULU GR	ALONG OR 6.2 /	UMBUMBULU ROAD (M 35) AND PROCEED TO AND RETURN ALONG THE SAME ROUTE IN
	DIN MP0	GANE AVENUE, RIGHT INTO NGWENYA GROO DNGELE LANE AND PROCEED TO SIMELANE D	VE, LEF RIVE. E	
12.3	ROU	JTE 3		
	(CO	NTINUATION OF ROUTES 1-2)		
	3.1 ⁻	TO ISIPINGO		
	THC	DCEED FROM M 35, LEFT INTO OLD MAIN ROAI DMAS AVENUE AND PROCEED TO ISIPINGO TA DEVERSE		FINTO ALEXANDRA AVENUE, RIGHT INTO IK "C" AND RETURN ALONG THE SAME ROUTE
12.4	ROU	JTE 3.2		
	то	PROSPECTON		
	ANE PRC	DCEED FROM M 35, LEFT INTO OLD MAIN ROAD PROCEED INTO PROSPECTON ROAD RIGHT DSPECTON ROAD AND PROCEED, LEFT INTO V D OLD MAIN ROAD AND PROCEED TO UMLAZI	INTO A	VENUE EAST, RETURN AND TURN RIGHT INTO X ROAD, INTO JEFFELS ROAD AND PROCEED

		transport Department: Transport Province of KwaZulu-Natal		GAZETTE LGKZNG12-2018-JUL REGION: ALL
12.5	3.3 TO DU	IRBAN		
	LEFT PF C PROSPEC MOORE R RIGHT OF	OLD MAIN ROAD ENTERED TO CTION ROAD TURN LEFT OF N COAD TURN RIGHT OF WARW WEST STREET ALIGHT ONL	O M35 WITH THE FOLLOWING ROUTES D JEFFELS ROAD CONTINUE TO WILCO V2 CONTINUE TO M4 (INKOSI ALBERT L ICK AVENUE GOES TO THE RANK AT O Y, TURN WITH LEFT OF FIELD STREET STREET AT THE RANK (RANK 104).	DX ROAD TURN RIGHT OF LUTHULI), GOES LEFT OF CITY MARKET ENTER WITH
	MARKET F OF SOUTH ABOVE RO IN M4 (INM TURN RIG	ROAD INTO WILLIAMS/ SYDN H COAST ROAD, LEFT OF HIN OUTE WHICH GOES TO UMLA (OSI ALBERT LUTHULI) TURN GHT TO VICTORIA STREET, AI	T OF ALBERT STREET, LEFT OF LEOPO EY ROAD, UMBILO ROAD / SARMA RO/ IALAYAS ROARD, RIGHT OF M14 INTO IZI. I RIGHT OF WEST STREET, TURN LEFT ND TURN RIGHT WITHQUEEN STRET AN AND TURN LEFT OF GREY STREET AN	AD, EDWIN SWALES, RIGHT N2 CONTINUE WITH THE OF RUSSELS STREET, ND GO TO RANK AT QUEEN
			E WITH DEVIS LANE IN THE RANK.	
	TURN RIG	GHT OF SMITH STREET CONT CTION OFF RAMP ENTER WIT	TURN LEFT OF GREY STREET CONTIN INUED TO M14, AND CONTINUED TO N H RIGHT OF PROSPECTON ROAD, COM AD ENTER TO OLD MAIN ROAD,	2 AND TURN LEFT TO
	TAXI RAN		ROAD (M35) AND GOES TO UMLAZI. IF TO SAVILLE STREET TURN RIGHT OF OVE.	
12.6	CONDITIC	DNS		
		NGERS MAY BE PICKED UP A /HICH WILL EXCLUDE BUS ST	ND/OR SET DOWN ONLY AT DESIGNATOPS.	TED TAXI RANKS OR TAXI
			ROPERTY IS NOT PERMITTED WITHOU DPY OF WHICH MUST BE SUPPLIED TO	
	ROUTE, A DOWN OF	S CONTEMPLATED IN SECTI	N AGREEMENT WITH OTHER OPERAT(ON 88(2)(b) OF ACT 22 OF 2000, THE PI UTE IS NOT PERMITTED. A COPY OF S	CKING UP AND SETTING
	IN THE DE		OR OFF STREET, ONLY THE TAXIS THA UPY THE RANK, EXCESS VEHICLES MU	
	MUNICIPA		THORITY MUST BE PRODUCED IN RES AJOR TOWNS AND CITIES AND IN PAR	
	HAS BEEN SHOULD I DUE TO IT THE BOAR	N APPROVED AND ALLOCATE T TRANSPIRE THAT THE ROU F HAVING BEEN APPROVED E	R PORTION OF A ROUTE IS SUBJECT ED IN GOOD FAITH AND THAT SUCH RO JTE OR PORTION THEREOF WILL, OR I BASED ON INCORRECT OR FALSE INFO RROR. IN SUCH INSTANCE THE OPER. RECTION.	DUTE WILL BE INVALID HAS CAUSED CONFLICT ORMATION SUPPLIED TO
		HICLE MUST BE COVERED B INSURANCE	Y MOTOR VEHICLE INSURANCE AS WE	ELL AS PERSONAL

		transport Department: Transport Province of KwaZulu-Natal		GAZETTE LGKZNG12-2018-JUL REGION: ALL
12.7	Route 6.2.	TO PROSPECTON		
	road, right	om M35, left into Old Main Road, right into Avenue East, return and turn right Umlazi as per the forward route in rev	into Prospecton Road and proceed,	
12.8	CONDITIC	ONS - BHEKITHEMBA TAXI ASSOCIA	TION	
	1.Passeng Bus Stops	ers may be picked up and / or set dow	n only at designated Taxi Ranks or Ta	axi Stops, which will exclude
		Ranking on private property is not per t be supplied to the Board	mitted without the written permission	of the Landlord, a copy of
	88(2)(b) of	having entered into an agreement with Act 22 of 2000, the picking up and set ch an agreement must be supplied to t	ting down down of passengers on suc	as contemplated in Section ch route is not permitted, a
	occupy the 5. Rank pe respect o	e, whether on Street or Off-street, only the e rank, excess vehicles must hold elsew ermits or letters of authority must be pro of all ranks in municipality arrears,in pa wn and cities.	vhere at designated holding areas oduced in	in the demarcated area may
	6. The allo to the co good fait transpire conflict c false info error. In returned	cation of any route or portion of a route ndition that it has been approved and a h and that such route will be invalid sh that the route portion thereof will, or h lue to it having been approved based or prmation supplied to the Board or as re such instance the operating license mu to the Board for correction. icle must be covered by motor vehicle	allocated in buld it as caused in incorrect or sult of an ist be	
		ersonal liability insurance.		

normalizant: NI NO. 88072 sociation: isting Lice NO. 57070	KLIPRIVER TAXI ASSOCIATION	2) 4) 6)	Gazette Number: LGKZNG12-2018-JUL Applicant Address: P.O BOX 3465 LADYSMITH 3370 Existing Licence Holder Address: P.O. BOX 3810 LADYSMITH
NO. 88072 sociation: isting Lice NO. 57070	71201089 KLIPRIVER TAXI ASSOCIATION nce Holder: NC MTAMBO		P.O BOX 3465 LADYSMITH 3370 Existing Licence Holder Address: P.O. BOX 3810 LADYSMITH
NO . 57070		6)	P.O. BOX 3810 LADYSMITH
no of annli			3370
he oi abbii	cation: DECEASED TRANSFER	8)	Operating Licence Number: LGKZN0303000209
hicle Type	: MINIBUS	10)	1 X 15 (SEATED) + 0 (STANDING)
gion: UTH	UKELA		
PROCEEL DRIEFON ROAD AN ALFRED S MURCHIN TURN RIG ALTERNA	TEIN ROAD AND TURN RIGHT INTO NEWC D PROCEED WITH THOMPSON ROAD INTO STREET ALONG SALLFRED STREET AND T ISON OFFLOAD AND TURN LEFT INTO KIN GHT INTO LYELL STREET TAXI RANK AND I TIVE: FRED STREET TURN LEFT INTO CRAWSH/	AND Ó ASTLE D ILLIN URN I G STR RETUF AW RC	FFLOAD ALONG D287 AND TURN RIGHT INTO E ROAD N11.TURN LEFT INTO THOMPSON NG ROAD, OFFLOAD, TURN RIGHT INTO LEFT INTO MURCHISON STREET ALONG REET AND TURN LEFT INTO LYELL STREET AND RN TO ILLING ROAD. DAD INTO CRAWSHAW ROAD INTO LYELL
	ALFRED S MURCHIN TURN RIG ALTERNA FROM ALI STREET A	ALFRED STREET ALONG SALLFRED STREET AND T MURCHINSON OFFLOAD AND TURN LEFT INTO KIN TURN RIGHT INTO LYELL STREET TAXI RANK AND I ALTERNATIVE: FROM ALFRED STREET TURN LEFT INTO CRAWSH,	FROM ALFRED STREET TURN LEFT INTO CRAWSHAW RC STREET ALONG LYELL STREET TURN LEFT INTO LYELL S

This gazette is also available free online at www.gpwonline.co.za

Printed by and obtainable from the Government Printer, Bosman Street, Private Bag X85, Pretoria, 0001. Contact Centre Tel: 012-748 6200. eMail: info.egazette@gpw.gov.za Publications: Tel: (012) 748 6053, 748 6061, 748 6065