

KwaZulu-Natal Province KwaZulu-Natal Provinsie

ISIFUNDAZWE SAKWAZULU-NATALI

Provincial Gazette • Provinsiale Koerant • Igazethi Yesifundazwe


(Registered at the post office as a newspaper) • (As 'n nuusblad by die poskantoor geregistreer) (Irejistiwee njengephephandaba eposihhovisi)

PIETERMARITZBURG

Vol. 12

6 SEPTEMBER 2018 6 SEPTEMBER 2018 6 KUMANDULO 2018 No. 1993

PART1 OF 2



q

IMPORTANT NOTICE:

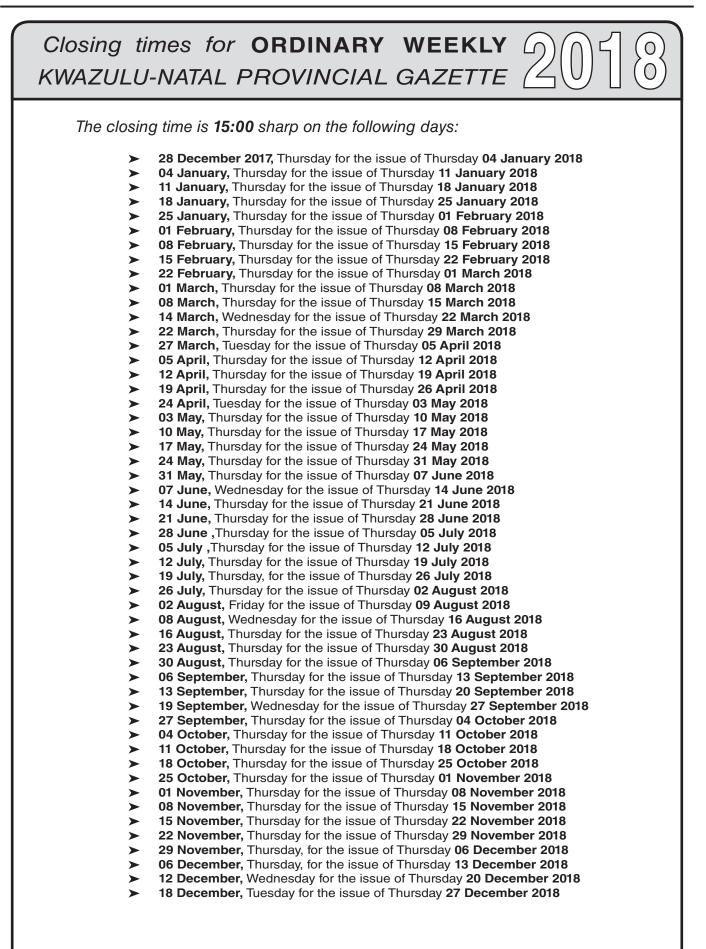
The Government Printing Works will not be held responsible for any errors that might occur due to the submission of incomplete / incorrect / illegible copy.

NO FUTURE QUERIES WILL BE HANDLED IN CONNECTION WITH THE ABOVE.

CONTENTS

		Gazette	Page
		No.	No.
	PROVINCIAL NOTICES • PROVINSIALE KENNISGEWINGS		
97	KZN Planning and Development Act (6/2008): Draft Consultation Paper and Draft Norms and Standards for		
	Enhancement and Protection of Landscape Character in KwaZulu-Natal for public comment	1993	11
98	Municipal Systems Act (32/2000): Umvoti Municipality: Rate tariffs for 2018/2019 financial year	1993	56
99	National Environmental Management: Protected Areas Act (57/2003): Kwa-Zulu Natal Nature Conservation		
	Board: Correction Notices	1993	59
36	Road Carrier Permits: KwaZulu-Natal	1993	67
	MUNICIPAL NOTICES • MUNISIPALE KENNISGEWINGS		
100	Local Government: Municipal Systems Act (32/2000): eThekwini Municipality: Film By-law, 2018	1993	211

No. 1993 3



LIST OF TARIFF RATES FOR PUBLICATION OF NOTICES

COMMENCEMENT: 1 APRIL 2018

NATIONAL AND PROVINCIAL

Notice sizes for National, Provincial & Tender gazettes 1/4, 2/4, 3/4, 4/4 per page. Notices submitted will be charged at R1008.80 per full page, pro-rated based on the above categories.

Pricing for National, Provincial - Variable Priced Notices			
Notice Type	Page Space	New Price (R)	
Ordinary National, Provincial	1/4 - Quarter Page	252.20	
Ordinary National, Provincial	2/4 - Half Page	504.40	
Ordinary National, Provincial	3/4 - Three Quarter Page	756.60	
Ordinary National, Provincial	4/4 - Full Page	1008.80	

EXTRA-ORDINARY

All Extra-ordinary National and Provincial gazette notices are non-standard notices and attract a variable price based on the number of pages submitted.

The pricing structure for National and Provincial notices which are submitted as **Extra ordinary submissions** will be charged at R3026.32 per page.

The **Government Printing Works** (**GPW**) has established rules for submitting notices in line with its electronic notice processing system, which requires the use of electronic *Adobe* Forms. Please ensure that you adhere to these guidelines when completing and submitting your notice submission.

CLOSING TIMES FOR ACCEPTANCE OF NOTICES

- 1. The *Government Gazette* and *Government Tender Bulletin* are weekly publications that are published on Fridays and the closing time for the acceptance of notices is strictly applied according to the scheduled time for each gazette.
- 2. Please refer to the Submission Notice Deadline schedule in the table below. This schedule is also published online on the Government Printing works website <u>www.gpwonline.co.za</u>

All re-submissions will be subject to the standard cut-off times. **All notices received after the closing time will be rejected**.

Government Gazette Type	Publication Frequency	Publication Date	Submission Deadline	Cancellations Deadline
National Gazette	Weekly	Friday	Friday 15h00 for next Friday	Tuesday, 15h00 - 3 working days prior to publication
Regulation Gazette	Weekly	Friday	Friday 15h00 for next Friday	Tuesday, 15h00 - 3 working days prior to publication
Petrol Price Gazette	Monthly	Tuesday before 1st Wednesday of the month	One day before publication	1 working day prior to publication
Road Carrier Permits	Weekly	Friday	Thursday 15h00 for next Friday	3 working days prior to publication
Unclaimed Monies (Justice, Labour or Lawyers)	January / September 2 per year	Last Friday	One week before publication	3 working days prior to publication
Parliament (Acts, White Paper, Green Paper)	As required	Any day of the week	None	3 working days prior to publication
Manuals	Bi- Monthly	2nd and last Thursday of the month	One week before publication	3 working days prior to publication
State of Budget (National Treasury)	Monthly	30th or last Friday of the month	One week before publication	3 working days prior to publication
Extraordinary Gazettes	As required	Any day of the week	Before 10h00 on publication date	Before 10h00 on publication date
Legal Gazettes A, B and C	Weekly	Friday	One week before publication	Tuesday, 15h00 - 3 working days prior to publication
Tender Bulletin	Weekly	Friday	Friday 15h00 for next Friday	Tuesday, 15h00 - 3 working days prior to publication
Gauteng	Weekly	Wednesday	Two weeks before publication	3 days after submission deadline
Eastern Cape	Weekly	Monday	One week before publication	3 working days prior to publication
Northern Cape	Weekly	Monday	One week before publication	3 working days prior to publication
North West	Weekly	Tuesday	One week before publication	3 working days prior to publication
KwaZulu-Natal	Weekly	Thursday	One week before publication	3 working days prior to publication
Limpopo	Weekly	Friday	One week before publication	3 working days prior to publication
Mpumalanga	Weekly	Friday	One week before publication	3 working days prior to publication

Government Gazette Type	Publication Frequency	Publication Date	Submission Deadline	Cancellations Deadline
Gauteng Liquor License Gazette	Monthly	Wednesday before the First Friday of the month	Two weeks before publication	3 working days after submission deadline
Northern Cape Liquor License Gazette	Monthly	First Friday of the month	Two weeks before publication	3 working days after submission deadline
National Liquor License Gazette	Monthly	First Friday of the month	Two weeks before publication	3 working days after submission deadline
Mpumalanga Liquor License Gazette	Bi-Monthly	Second & Fourth Friday	One week before publication	3 working days prior to publication

EXTRAORDINARY GAZETTES

3. *Extraordinary Gazettes* can have only one publication date. If multiple publications of an *Extraordinary Gazette* are required, a separate Z95/Z95Prov *Adobe* Forms for each publication date must be submitted.

NOTICE SUBMISSION PROCESS

- 4. Download the latest *Adobe* form, for the relevant notice to be placed, from the **Government Printing Works** website <u>www.gpwonline.co.za</u>.
- 5. The *Adobe* form needs to be completed electronically using *Adobe Acrobat / Acrobat Reader*. Only electronically completed *Adobe* forms will be accepted. No printed, handwritten and/or scanned *Adobe* forms will be accepted.
- 6. The completed electronic *Adobe* form has to be submitted via email to <u>submit.egazette@gpw.gov.za</u>. The form needs to be submitted in its original electronic *Adobe* format to enable the system to extract the completed information from the form for placement in the publication.
- 7. Every notice submitted **must** be accompanied by an official **GPW** quotation. This must be obtained from the *eGazette* Contact Centre.
- 8. Each notice submission should be sent as a single email. The email **must** contain **all documentation relating to a particular notice submission**.
 - 8.1. Each of the following documents must be attached to the email as a separate attachment:
 - 8.1.1. An electronically completed Adobe form, specific to the type of notice that is to be placed.
 - 8.1.1.1. For National *Government Gazette* or *Provincial Gazette* notices, the notices must be accompanied by an electronic Z95 or Z95Prov *Adobe* form
 - 8.1.1.2. The notice content (body copy) **MUST** be a separate attachment.
 - 8.1.2. A copy of the official **Government Printing Works** quotation you received for your notice. (*Please see Quotation section below for further details*)
 - 8.1.3. A valid and legible Proof of Payment / Purchase Order: **Government Printing Works** account customer must include a copy of their Purchase Order. **Non-Government Printing Works** account customer needs to submit the proof of payment for the notice
 - 8.1.4. Where separate notice content is applicable (Z95, Z95 Prov and TForm 3, it should **also** be attached as a separate attachment. (*Please see the Copy Section below, for the specifications*).
 - 8.1.5. Any additional notice information if applicable.

- 9. The electronic *Adobe* form will be taken as the primary source for the notice information to be published. Instructions that are on the email body or covering letter that contradicts the notice form content will not be considered. The information submitted on the electronic *Adobe* form will be published as-is.
- 10. To avoid duplicated publication of the same notice and double billing, Please submit your notice **ONLY ONCE.**
- 11. Notices brought to **GPW** by "walk-in" customers on electronic media can only be submitted in *Adobe* electronic form format. All "walk-in" customers with notices that are not on electronic *Adobe* forms will be routed to the Contact Centre where they will be assisted to complete the forms in the required format.
- 12. Should a customer submit a bulk submission of hard copy notices delivered by a messenger on behalf of any organisation e.g. newspaper publisher, the messenger will be referred back to the sender as the submission does not adhere to the submission rules.

QUOTATIONS

- 13. Quotations are valid until the next tariff change.
 - 13.1. Take note: GPW's annual tariff increase takes place on 1 April therefore any quotations issued, accepted and submitted for publication up to 31 March will keep the old tariff. For notices to be published from 1 April, a quotation must be obtained from GPW with the new tariffs. Where a tariff increase is implemented during the year, GPW endeavours to provide customers with 30 days' notice of such changes.
- 14. Each quotation has a unique number.
- 15. Form Content notices must be emailed to the eGazette Contact Centre for a quotation.
 - 15.1. The *Adobe* form supplied is uploaded by the Contact Centre Agent and the system automatically calculates the cost of your notice based on the layout/format of the content supplied.
 - 15.2. It is critical that these *Adobe* Forms are completed correctly and adhere to the guidelines as stipulated by **GPW**.

16. APPLICABLE ONLY TO GPW ACCOUNT HOLDERS:

- 16.1. GPW Account Customers must provide a valid GPW account number to obtain a quotation.
- 16.2. Accounts for **GPW** account customers **must** be active with sufficient credit to transact with **GPW** to submit notices.
 - 16.2.1. If you are unsure about or need to resolve the status of your account, please contact the GPW Finance Department prior to submitting your notices. (If the account status is not resolved prior to submission of your notice, the notice will be failed during the process).

17. APPLICABLE ONLY TO CASH CUSTOMERS:

- 17.1. Cash customers doing **bulk payments** must use a **single email address** in order to use the **same proof of payment** for submitting multiple notices.
- 18. The responsibility lies with you, the customer, to ensure that the payment made for your notice(s) to be published is sufficient to cover the cost of the notice(s).
- 19. Each quotation will be associated with one proof of payment / purchase order / cash receipt.

19.1. This means that the quotation number can only be used once to make a payment.

COPY (SEPARATE NOTICE CONTENT DOCUMENT)

- 20. Where the copy is part of a separate attachment document for Z95, Z95Prov and TForm03
 - 20.1. Copy of notices must be supplied in a separate document and may not constitute part of any covering letter, purchase order, proof of payment or other attached documents.

The content document should contain only one notice. (You may include the different translations of the same notice in the same document).

20.2. The notice should be set on an A4 page, with margins and fonts set as follows:

Page size = A4 Portrait with page margins: Top = 40mm, LH/RH = 16mm, Bottom = 40mm; Use font size: Arial or Helvetica 10pt with 11pt line spacing;

Page size = A4 Landscape with page margins: Top = 16mm, LH/RH = 40mm, Bottom = 16mm; Use font size: Arial or Helvetica 10pt with 11pt line spacing;

CANCELLATIONS

- 21. Cancellation of notice submissions are accepted by GPW according to the deadlines stated in the table above in point 2. Non-compliance to these deadlines will result in your request being failed. Please pay special attention to the different deadlines for each gazette. Please note that any notices cancelled after the cancellation deadline will be published and charged at full cost.
- 22. Requests for cancellation must be sent by the original sender of the notice and must accompanied by the relevant notice reference number (N-) in the email body.

AMENDMENTS TO NOTICES

23. With effect from 01 October 2015, GPW will not longer accept amendments to notices. The cancellation process will need to be followed according to the deadline and a new notice submitted thereafter for the next available publication date.

REJECTIONS

- 24. All notices not meeting the submission rules will be rejected to the customer to be corrected and resubmitted. Assistance will be available through the Contact Centre should help be required when completing the forms. (012-748 6200 or email <u>info.egazette@gpw.gov.za</u>). Reasons for rejections include the following:
 - 24.1. Incorrectly completed forms and notices submitted in the wrong format, will be rejected.
 - 24.2. Any notice submissions not on the correct Adobe electronic form, will be rejected.
 - 24.3. Any notice submissions not accompanied by the proof of payment / purchase order will be rejected and the notice will not be processed.
 - 24.4. Any submissions or re-submissions that miss the submission cut-off times will be rejected to the customer. The Notice needs to be re-submitted with a new publication date.

APPROVAL OF NOTICES

- 25. Any notices other than legal notices are subject to the approval of the Government Printer, who may refuse acceptance or further publication of any notice.
- 26. No amendments will be accepted in respect to separate notice content that was sent with a Z95 or Z95Prov notice submissions. The copy of notice in layout format (previously known as proof-out) is only provided where requested, for Advertiser to see the notice in final Gazette layout. Should they find that the information submitted was incorrect, they should request for a notice cancellation and resubmit the corrected notice, subject to standard submission deadlines. The cancellation is also subject to the stages in the publishing process, i.e. If cancellation is received when production (printing process) has commenced, then the notice cannot be cancelled.

GOVERNMENT PRINTER INDEMNIFIED AGAINST LIABILITY

- 27. The Government Printer will assume no liability in respect of-
 - 27.1. any delay in the publication of a notice or publication of such notice on any date other than that stipulated by the advertiser;
 - 27.2. erroneous classification of a notice, or the placement of such notice in any section or under any heading other than the section or heading stipulated by the advertiser;
 - 27.3. any editing, revision, omission, typographical errors or errors resulting from faint or indistinct copy.

LIABILITY OF ADVERTISER

28. Advertisers will be held liable for any compensation and costs arising from any action which may be instituted against the Government Printer in consequence of the publication of any notice.

CUSTOMER INQUIRIES

Many of our customers request immediate feedback/confirmation of notice placement in the gazette from our Contact Centre once they have submitted their notice – While **GPW** deems it one of their highest priorities and responsibilities to provide customers with this requested feedback and the best service at all times, we are only able to do so once we have started processing your notice submission.

GPW has a 2-working day turnaround time for processing notices received according to the business rules and deadline submissions.

Please keep this in mind when making inquiries about your notice submission at the Contact Centre.

- 29. Requests for information, quotations and inquiries must be sent to the Contact Centre ONLY.
- 30. Requests for Quotations (RFQs) should be received by the Contact Centre at least **2 working days** before the submission deadline for that specific publication.

PAYMENT OF COST

- 31. The Request for Quotation for placement of the notice should be sent to the Gazette Contact Centre as indicated above, prior to submission of notice for advertising.
- 32. Payment should then be made, or Purchase Order prepared based on the received quotation, prior to the submission of the notice for advertising as these documents i.e. proof of payment or Purchase order will be required as part of the notice submission, as indicated earlier.
- 33. Every proof of payment must have a valid **GPW** quotation number as a reference on the proof of payment document.
- 34. Where there is any doubt about the cost of publication of a notice, and in the case of copy, an enquiry, accompanied by the relevant copy, should be addressed to the Gazette Contact Centre, **Government Printing Works**, Private Bag X85, Pretoria, 0001 email: <u>info.egazette@gpw.gov.za</u> before publication.
- 35. Overpayment resulting from miscalculation on the part of the advertiser of the cost of publication of a notice will not be refunded, unless the advertiser furnishes adequate reasons why such miscalculation occurred. In the event of underpayments, the difference will be recovered from the advertiser, and future notice(s) will not be published until such time as the full cost of such publication has been duly paid in cash or electronic funds transfer into the **Government Printing Works** banking account.
- 36. In the event of a notice being cancelled, a refund will be made only if no cost regarding the placing of the notice has been incurred by the **Government Printing Works**.
- 37. The **Government Printing Works** reserves the right to levy an additional charge in cases where notices, the cost of which has been calculated in accordance with the List of Fixed Tariff Rates, are subsequently found to be excessively lengthy or to contain overmuch or complicated tabulation.

PROOF OF PUBLICATION

- 38. Copies of any of the *Government Gazette* or *Provincial Gazette* can be downloaded from the **Government Printing Works** website <u>www.gpwonline.co.za</u> free of charge, should a proof of publication be required.
- 39. Printed copies may be ordered from the Publications department at the ruling price. The **Government Printing Works** will assume no liability for any failure to post or for any delay in despatching of such *Government Gazette*(s)

GOVERNMENT PRINTING WORKS CONTACT INFORMATION

Physical Address:	Postal Address:	GPW Banking Details:
Government Printing Works	Private Bag X85	Bank: ABSA Bosman Street
149 Bosman Street	Pretoria	Account No.: 405 7114 016
Pretoria	0001	Branch Code: 632-005
For Gazette and Notice submiss	ions: Gazette Submissions:	E-mail: submit.egazette@gpw.gov.za
For queries and quotations, contact: Gazette Contact Centre:		E-mail: info.egazette@gpw.gov.za
		Tel: 012-748 6200
Contact person for subscribers:	Mrs M. Toka:	E-mail: subscriptions@gpw.gov.za
		Tel: 012-748-6066 / 6060 / 6058
		Fax: 012-323-9574

PROVINCIAL NOTICES • PROVINSIALE KENNISGEWINGS

PROVINCIAL NOTICE 97 OF 2018

DEPARTMENT OF COOPERATIVE GOVERNANCE AND TRADITIONAL AFFAIRS

The MEC of The Department of Cooperative Governance and Traditional Affairs hereby publishes the Draft Consultation Paper and Draft Norms and Standards for Enhancement and Protection of Landscape Character in KwaZulu Natal for public comment in terms of the KZN Planning and Development Act No.6 of 2008.

Members of the public are invited to submit written comments within 30 calendar days of the publication of this notice to the following address:

By Post to: Assistant Director: Norms and Standards Attention: Mrs Melissa Pillay 7 Buro Cresent, Mayville, Durban 4001

By e-mail to: Melissa.Pillay@kzncogta.gov.za

Comments received after the closing date will not be considered.

CONSULTATION PAPER: DRAFT PROVINCIAL PLANNING NORMS AND STANDARDS - MAP & PROVISIONS REGARDING TOURISM CAPACITY IN RELATION TO LANDSCAPE CHARACTER IN KWASANI SUBREGION Prepared by the KWAZULU-NATAL PLANNING & DEVELOPMENT ACT, 2008, NORMS AND STANDARDS STEERING COMMITTEE: PROTECTION & ENHANCEMENT OF THE CHARACTER OF KWAZULU-NATAL'S LANDSCAPES, 19 FEBRUARY 2018

EXECUTIVE SUMMARY

Chapter 11 of the KwaZulu-Natal Planning and Development Act, 2008 (the Act) empowers Province to draft norms and standards to guide municipal decision-making on certain planning and development matters. The Act makes provision for a Steering Committee to assist the responsible Member of the Executive Council in the preparation of norms and standards. This involves preparation of a consultation paper that contains (section 140 of the Act), amongst other things, draft norms and standards. In this light, this document serves as a consultation paper and draft norms and standards are proposed in **Appendix 1**.

The draft norms and standards concern the management of the impact of tourism development upon the character of landscapes within a specified area in the uKhahlamba-Drakensberg region of KwaZulu-Natal. This is consistent with section 136(d) of the Act, which provides for norms and standards for a specified area within the Province.

This document explains the draft norms and standards. Landscape character and its management is identified as a Provincial interest and a landscape character assessment has been undertaken for the specified area, which the local municipality supported. The draft norms and standards apply the landscape character assessment in law - because of the importance of landscape character and the pressures upon it in the specified area, there is a need to regulate its management though Provincial norms and standards.

The draft norms and standards, contained in **Appendix 1** of this report, are summarized as follows.

Landscape character is fundamental to people's existence. An important issue in the uKhahlamba-Drakensberg region concerns the management of tourism development in rural areas. On one hand, sense of place of the countryside is strongly tied to the tourism image upon which the tourism industry depends. On the other hand, tourism developments, unless adequately managed can and do erode sense of place. Tourism development has been identified as a cause of impact in the region and requires management. Furthermore, attention must be given to the equitable development of tourism.

In all these instances, landscape character assessment is an important tool for the management of the tourism resource base. Therefore, these norms and standards apply a landscape character assessment that was undertaken in the southern uKhahlamba-Drakensberg, in a manner intended to promote equitable development of tourism within the capacity of its landscape.

Landscape character management is identified as a Provincial interest under the mandate of the KwaZulu-Natal Department of Co-operative Governance and Traditional Affairs (KZN COGTA).

The norms and standards, which are to be regulated under the Planning and Development Act, 2008, are consistent with the provisions of the Spatial Planning and Land Use Management Act, 2013.

The norms and standards pursue the aims of sustainable development as defined in legislation and a policy position is set out. Together with principles identified in legislation, certain principles of

relevance to landscape character management are identified: for example, promotion of equity. These lead to the goal of the norms and standards that involve the protection, restoration and enhancement of the landscape character of the area of interest through the regulation of tourism development.

The threefold objectives for the area deal with the role of local government in tourism and landscape character management; the Provincial monitoring and review role; and a point of last recourse wherein KZN COGTA is empowered to take action in the Provincial interest as necessary. These goals centre upon the regulation of proposals for tourism use and development with an understanding of the capacity of the landscape character areas for tourism, which derives from the KwaSani landscape character assessment.

The norms and standards allow for the classification of tourism proposals in accordance with their impacts upon landscape character. A schedule of the capacity of the landscape to accommodate various tourism types with differing levels on impact is provided. In the application of this schedule, rural tourism developments are either low-impact, free-entry types or higher impact types subject to consent. The Provincial interest is reflected in certain conditions of consent to be applied, which effectively binds local government approvals to the provisions of the norms and standards. Building plan approvals are also linked to landscape character management.

Landscape management is required to be addressed in the municipal integrated development plan and spatial development frameworks, as well as the scheme. The municipality is required to keep a public record of free-entry uses and tourism development applications, of which KZN COGTA is to be informed. The Provincial role in capacity-exceeding development is set out as well as Provincial monitoring and review.

The regulations include general provisions and statements of legal effect and stringency.

CONTENTS

1	PURPOSE OF THIS REPORT	4
2	INTRODUCTION	4
3	KEY TERMS	4
3.1	Landscape	4
3.2	Landscape character	4
3.3	Landscape character assessment	5
4	BACKGROUND TO THE DRAFT NORMS AND STANDARDS	5
5	NEED FOR THE DRAFT NORMS AND STANDARDS	6
5.1	Importance of landscape character	7
5.2	Regional planning importance	8
5.3	Tourism pressure and socio-economic marginalisation	11
5.4	Weaknesses in management of tourism development	11
5.5	Good administration	14
5.6	Clarification of mandates	15
6	KEY ISSUES	15
6.1	Definitions	15
6.2	Background	15
6.3	Intention	15
6.4	Mandates	16
6.5	Aims	18
6.6	Policy position	19
6.7	Guiding principles	19
6.8	Goal	19
6.9	Objectives	20
6.10	Tourism capacity	20
6.11	Use and development of land for tourism	21
6.12	Conditions of consent	22
6.13	Incorporation into municipal integrated development plan and spatial	22
	development framework	
6.14	Incorporation into the municipal scheme	23
6.15	Approval of building plans	23
6.16	Municipal record keeping	23
6.17	Provincial monitoring and review	23
6.18	Provincial application	23
6.19	General provisions	24
		24
REFERENCE	ES	
		26
Abbreviati	ons and definitions	
		27
APPENDIX	1: DRAFT PROVINCIAL PLANNING NORMS AND STANDARDS	

1. PURPOSE OF THIS REPORT

This report proposes norms and standards under the KwaZulu-Natal Planning and Development Act, 2008, (**the Act**) for the management of the impact of tourism development upon the character of landscapes within a specified area in the uKhahlamba-Drakensberg region of KwaZulu-Natal. This report is intended for consultation purposes. It explains the proposed norms and standards.

The specified area is an area that approximated the 2009 KwaSani municipal area of jurisdiction and parts of the neighbouring district management area that fell outside of the Protected Area. (This area is also referred to as the *study area* in this report).

2. INTRODUCTION

This report explains the proposed norms and standards that are set out in **Appendix 1.** It is structured as follows:

- Section 3 defines key terms that are uses throughout the report.
- Section 4 provides a background to the draft norms and standards.
- Section 5 discusses the need for the draft norms and standards.
- **Section 6** provides an overview of the draft norms and standards and sets out the key issues to be addressed.

3. KEY TERMS

The terms 'landscape', 'landscape character' and 'landscape character assessment' are used throughout this report. The meanings of these key terms are introduced below.

3.1 Landscape

Landscape is a human concept – it encompasses how we view the land; how we hear, smell and feel our surroundings; and the feelings, memories or associations. Landscape reflects the relationship between people and place. The interaction of natural components and cultural patterns creates the rich diversity of landscapes, with their own distinctive features and sense of place. (CA and SNH, 2002).

Landscape is defined as human perception of the land conditioned by knowledge and identity with a place. *Landscape* is about the relationship between people and place. It provides the setting for our day-to-day lives. The term does not mean just special or designated landscapes and it does not only apply to the countryside. Landscape can mean a small patch of urban wasteland as much as a mountain range, and an urban park as much as an expanse of lowland plain. It results from the way that different components of our environment - both natural (the influences of geology, soils, climate, flora and fauna) and cultural (the historical and current impact of land use, settlement, enclosure and other human interventions) - interact together and are perceived by us. People's perceptions turn land into the concept of landscape. This is not just about visual perception, or how we see the land, but also how we hear, smell and feel our surroundings, and the feelings, memories or associations that they evoke. (CA and SNH, 2002).

3.2 Landscape character

Landscape character is concerned with the sense of place of different areas and regions – the essential attributes of a place that give rise to its unique and memorable qualities.

Landscape character is defined as a distinct, recognizable and consistent pattern of elements in the landscape that makes one landscape different from another, rather than better or worse. Particular combinations of geology, landform, soils, vegetation, land use, field patterns and human settlement

create character. **(CA and SNH, 2002).** Landscape character, which is the pattern that arises from particular combinations of the different components, can provide a sense of place to our surroundings.

3.3 Landscape character assessment

Landscape character assessment is a tool for managing landscape character. It has emerged as an appropriate way to look at landscape because it provides a structured approach to identifying character and distinctiveness as well as value. (**CA and SNH, 2002**). Landscape character assessment of the study area recognizes the important role tourism development plays in shaping the character of the landscape.

Landscape character assessment is the process of systematic description, classification and analysis of landscape, in order to identify, describe and understand its character (**Scottish Natural Heritage**, **2016**).

Landscape character assessment involves description and evaluation (CA and SNH, 2002):

- Identifying, mapping, classifying and describing landscape character. This is a relatively value-free process.
- The process of making judgments based on landscape character to inform a range of different decisions: for example, the management of tourism development in terms of landscape character.

4. BACKGROUND TO THE DRAFT NORMS AND STANDARDS

The introduction of the KwaZulu-Natal Planning and Development Act, 2008, allowed Province to produce norms and standards to guide planning and development. Five broad topics were identified as subject matter for norms and standards. One of the topics involved management of the character of KwaZulu-Natal's landscapes – the norms and standards proposed in this report are a part of this initiative.

Chapter 11 of the KwaZulu-Natal Planning and Development Act, 2008, (**the Act**) sets out a procedure for drafting norms and standards. In terms of this, the MEC: KZN COGTA appointed a Committee to draft norms and standards relating to the topic of landscape character. As a result, the Committee identified a number of landscape character management issues. It also recognized that landscape character assessments had been done in the uKhahlamba-Drakensberg region, piloted by KZN COGTAs study of 2009 KwaSani Local Municipal area and adjacent district management area (outside of the World Heritage Site). Consequently, the study of the KwaSani subregion was see a pilot in a broader Provincial initiative.

The uKhahlamba-Drakensberg landscape character assessments came about in the following way. In 2007 an opportunity arose to develop an understanding of landscape character in KwaSani Local Municipality. The KwaSani landscape character assessment was prompted by the implementation of World Heritage Convention. The uKhahlamba-Drakensberg Park had been listed as a World Heritage Site, requiring a buffer zone surrounding the nominated property. The purpose of this zone is effective protection of the nominated property which has complementary legal and/or customary restrictions placed on its use and development to give an added layer of protection to the property.

Landscape values were included in the Site's nomination. Ezemvelo KZN Wildlife, the management Authority for this World Heritage Site, convened inter-departmental committees in order to develop a buffer zone. Spatial Planning Directorate of KwaZulu-Natal's Department of Local Government and Traditional Affairs (currently **KZN COGTA**) was asked to champion the landscape issue.

At the outset, it was recognized that appropriate management of landscapes surrounding the Park benefits KwaSani and its people and supports the values underpinning the World Heritage Site. Moreover, KwaSani's landscape is an important tourism asset in its own right. In this instance, sustainable tourism needs good landscape management. In the face of pressure for tourism and related development, this suggested the management of landscape character throughout the KwaSani municipal area.

Although concern with the distinctive qualities of KwaSani's landscape was not new, means of dealing with this concern involved relatively recent developments. Widely-accepted tools became available to deal with landscape character in a systematic way, although local application in KwaZulu-Natal was not evident when the KwaSani study was done. Certainly, with KZN COGTAs landscape character assessment, KwaSani was the first municipality in the province to use landscape character management in a systematic manner in integrated development planning.

Therefore, the landscape character assessment of the KwaSani subregion (the study area) was a pilot study that was documented, inter alia, in a Technical Report (**Escott and Kiepiel, 2009**) and an updated landscape character assessment (**Kiepiel and Escott, 2017**). The KwaSani assessment was followed by Ezemvelo KZN Wildlife-commissioned landscape character assessments for the remaining municipalities in the uKhahlamba-Drakensberg region (see, for example, **Quayle et al, 2011**).

The KwaSani landscape character assessment described the study area in terms of 40 landscape character types, containing over 650 landscape character areas. The latter areas are farm size on average but some are under 5ha in size. The assessment determined the impacts that different types of tourism development would have on the character of the landscape. This gave a measure of the capacity of the landscapes of the study area to absorb different types of tourism without negatively affecting landscape character.

Therefore, the proposed norms and standards now look at taking forward the landscape character assessment into legislation and give landscape management legal status.

5. NEED FOR THE DRAFT NORMS AND STANDARDS

There are a number of compelling reasons for the norms and standards, which are discussed under the following headings:

- Importance of landscape character
- Regional planning importance
- Tourism pressure and socio-economic marginalisation
- Weaknesses in management of tourism development
- Good administration
- Clarification of mandates

5.1 Importance of landscape character

Although the importance of landscape character may not be a sufficient reason in itself for norms and standards, it People value landscape for many different reasons, not all of them related to traditional concepts of aesthetics and beauty. It can provide habitats for wildlife and a cultural record of how people have lived on the land and harnessed its resources. Landscape can have social and community value, as an important part of people's day-today lives. It can contribute to a sense of identity, well-being, enjoyment and inspiration. It has economic value, providing the context for economic activity and often being a central factor in attracting business and tourism. (CA and SNH. 2002).

7

is a necessary condition – why bother if it is unimportant. However, the following reinforce the need for the norms and standards.

The primary reason for the norms and standards flows from the notion of sustainable development – landscape character is important to people and their environment. Our quality of life is fundamentally affected by the *distinctive* quality – the landscape character - of the place in which daily life is lived. Some examples follow.

Economic importance: Landscape character underpins the image upon which rural tourism is based – tourism management implies landscape management. **Zurick (1990)** emphasizes that the success of resource-based tourism depends upon the authenticity of the image developed. Landscape character may also support regional products – 'products of place' - by linking a product to a place of unique character: for example, regional foods or crafts.

Psychological importance – orientation: A landscape with a distinct character provides people with objects for orientation as they move through the landscape. This is important in daily life as well as for visitors in the region.

Psychological importance – a basis for people's sense of belonging: Landscape also offers objects that people can identify with and gives people a start for making sense of their existence. A local example can be found in the mythology of Nomkhubulwana, who symbolizes fertility. Nomkhubulwana is also said to 'present the appearance of a beautiful landscape with verdant forests on some parts of her body, grass-covered slopes on others and cultivated fields on the rest' (Krige, 1988).

Cultural importance: Over time, peoples' interaction with place becomes embedded in culture: for example language. In turn, landscape becomes an expression of history and culture.

Historical and social importance: Landscape evolves over time and is steeped in history, memories and meanings: for example, Siphongweni, Hodgson's Peaks.

Ecological importance: Techniques emerging from landscape ecology highlight the importance of considering landscapes as a whole and particularly the connectivity of habitats - an understanding of the landscape provides a solid basis for developing visions for enhancing biodiversity (Countryside Character Network Workshop, 2005).

Aesthetic importance: A foremost art historian presented the following to the Italian Senate: "Landscape is the undeniable piece of artistic and cultural property and the foundation of any nation", underscoring that "the aesthetic aspect of the environment is the result and not the precondition or cause of good policy, a good economy and a good administration of the environment." (Isman, 2002).

Planning importance: Internationally, landscape character and its assessment are increasing in importance as a planning tool: for example, in support of World Heritage Site values. Landscape Character Assessment is not a preservation tool, but a tool to inform how change is managed (CA and SNH, 2002). It may form the basis of local development plans such as the municipality's spatial development framework. The regional planning importance is discussed below.

5.2 Regional planning importance

Regional planning is a constitutional responsibility of Province. Regional planning concerns peoplein-place and landscape concerns place. It follows that landscape character management as discussed here underpins regional planning. In these terms, the need for the norms and standards on landscape character management is linked to the reasons for the importance of regional planning, which include the following (after **Dewar and Kiepiel, 1997**):

Mediating between different kinds of evaluations: Frequently, decision-makers are required to mediate in conflicts about different values placed on the landscape resource, because there are different ways of placing a value on a resource. Clashes between interest to conserve and interests to physically develop a landscape resource are not uncommon. The benefits of physical improvements are tangible, and can often be counted: for example, in jobs created or rates generated. The benefits of protection of landscape character are commonly less tangible and often immeasurable. As discussed earlier, these may derive from social values such as cultural and religious values (e.g. a living heritage landscape); or the conservation value of a resource in its unimproved or rehabilitated state.

The importance of landscape character assessment in mediating conflicts lies in providing a framework for evaluation that is greater than those of the conflicting interests. Because a landscape character assessment is a multi-dimensional framework, it is a statement of consensus on the various values derived from biodiversity, economic, heritage, social and other such considerations – it shows the value of the landscape as part of a bigger pattern. It locates an issue in a wider pattern of events and places.

Providing a framework for the rational allocation of resources: In situations of great need, such as in KwaZulu-Natal, demand for developmental resources massively outstrips those that can be supplied. It is therefore in the interest of groups in need that resource allocation occurs rationally. For this reason, it is essential that there is an agreed framework for resource allocation that is based on broader issues such as fairness or equity, and efficiency of resource use.

Landscape character assessment contributes such a framework. It is a systematic method driven by sustainable development aims, providing a rational approach to allocation of the landscape resource.

Managing negative externalities: An externality is an economic term. It refers to the effects that one producer's or consumer's actions have on others – it is thus a spillover or external effect of actions of individuals. They reflect the consequences for welfare that are not fully accounted for in the pricing and trading system involving individuals.

Positive externalities, or external economies, improve the range of options available to others. For example, location of a string of tourism-related hill towns in a rural area attracts numbers of people, providing opportunities for economic and other services. It also calls from transportation links, leading to tourism corridor development with wider social and economic benefits.

This also illustrates the role of landscape character management in regional planning – setting the preconditions for external economies to arise is a fundamentally important part of regional planning. For example, identification of landscapes of high capacity for tourism developments directly feeds into capital investment frameworks of regional plans.

Negative externalities, or external diseconomies, have the reverse effect – they occur when individual actions worsen the circumstances of others. A typical externality relates to the private use of the rural landscape in a way that disrupts patterns of rural life or the quality of the landscape: the individual may benefit but many other people are worse off.

Negative externalities often give rise to conflicts between groups, or between individuals and groups. These draft norms and standards, based on landscape character assessment, provides a

framework for mediating these conflicts. Central to the regulations is an explicit understanding and management of the degree of impact of varying tourism types.

Optimizing the performance of the whole: At the heart of regional planning is a concern with the whole. Regional planning is about natural systems, economies and lifestyles. It requires a systematic way of thinking that involves understanding the relationships between parts and how these can be integrated so that each benefits the other. It involves a way of thinking that is concerned with optimizing the performance of the whole as opposed to maximizing the performance of any one part – it recognizes that compromises and trade-offs are an essential part of the planning process. For example, if regional roads are seen simply in terms of maximizing movement, the potential of a tourism corridor may be missed; or wild lands compromised. This results in limitations or removal of opportunities for businesses to establish.

Landscape character assessment plays a vital role in this systematic way of thinking. Rather than the comprehensive collection of frequently-useless data, landscape character assessment assembles data in an integrated manner, such that places are described as a result of the interplay of natural systems, infrastructure and movement, social and economic systems and human settlement. It analyses data in a manner that is centrally relevant to the development of rural tourism.

Responding to changing time and spatial scales: An important aspect of viewing a region as a totality involves seeing it in terms of its multiple time and spatial scales.

Seen in time, regional planning is not simply concerned with the present and the immediate future. The natural environment, the original basis of the region, is overlain by civilizations of prehistory and history, and is the basis of those of the future. Regional planning has regard for these multiple time scales. Each generation has responsibility to future generations and, in turn, is the inheritor of past legacies and the custodian of things of values of the past. Landscape character assessment, with its aims of sustainable development, is central to this.

In a similar way, the region is viewed in its multiple spatial dimensions – the overall entity simultaneously comprises places within the region, and the region is also a part of larger places and the world.

It is not easy to hold in mind these multiple time and spatial scales of the region at the same time, and to consider any regional issue in these terms. This, however, is essential to regional design. This is what makes regional planning of importance to individuals and interest groups.

Commonly, most individuals and interest groups are concerned, and informed, mainly about issues that immediately affect their lives – issues that are close to them in time and space. Where conflicts of interest between these individuals or groups arise, there is no assurance that wise decision-making will result without a broader perspective on the issue.

It is the responsibility of regional planning to provide a broader space-time framework for decision making. Again, landscape character assessment is pivotal. Its basis includes an understanding of the natural and cultural heritage of the region. Its time dimension derives from its aims of protection, restoration and enhancement for current and future generations.

Understanding the relative value of resources: An important aspect of viewing the region in its multiple time and spatial scales relates to the value of resources. The value of resources, and what is possible for the economies of different regions, is not the same from place to place. Resources that have little value nationally may have great value regionally or locally. Similarly, resource values in a region vary with time – while the immediate value of a resource such as wild lands on the periphery

of the region may be seen to have little value or conservation significance, perceptions of value change with time.

From a tourism perspective, the landscape character assessment plays an important role in identifying the entire range of tourism capacity from rudimentary projects to hill towns. Because this is identified regionally, the role of local resources in a wider system are seen: for example, individual pockets of land of low capacity assume far greater significance when their spatial distribution and linkage is seen, suggesting regional hiking or trekking trails involving a number of different tourism operators.

Aggregation and disaggregation: In situations where enormous challenges are faced, as with South Africa's development, the principle of disaggregation – breaking down very large problems into manageable bites – is fundamental. In this regard, the hierarchical nature of the landscape character assessment is an appropriate instrument to give national and provincial policies and strategies substance.

The reverse applies in the process of aggregation.

Needs and priorities identified on the ground are a primary input into the allocation of resources by higher levels of government. The contribution of landscape character assessment, which provides a geographic framework to house peoples' values in relation to place, is a relevant tool for sectoral integration at the fine scale upwards. Clearly, it facilitates a geographical basis of planning required by the Spatial Planning and Land Use Management Act, 2013.

Regional identity: This is the experience of regional uniqueness and difference. From a regional planning perspective, this uniqueness is an important key to the economic future of the region. It contains enormous potentials for tourism of all kinds, it offers particular lifestyles (a factor which may well become increasingly important in attracting investment); and because, if properly managed, a region can move towards a dynamic balance between wild, agricultural and urban landscapes, with the benefits of economic diversification that this implies.

It is essential, therefore, that this uniqueness be maintained and enhanced. Landscape character management is central to this.

5.3 Tourism pressure and socio-economic marginalisation

This section examines the socio-economic and landscape problems that currently arise in relation to tourism development in the area.

The World Heritage Site Buffer Zone Technical Committee has conducted a ranking analysis in order to isolate the ten utilisation practices that are to form the priority focus of management attention in the Buffer Zone (**Forster, 2007**). Of these, management of tourism development and associated infrastructure features highly. Various problems and pressures have been identified with tourism development in the uKhahlamba-Drakensberg region. The following highlights a twofold problem that pertains to the region and the study area: socio-economic marginalization and tourism impact upon landscape character.

Firstly, socio-economic marginalization is a widely recognized feature of South Africa's tourism economy. This is reflected in core policy concerns, which include various forms of empowerment (particularly in ecotourism); the promotion of individual entrepreneurship in tourism; and of new SMME opportunities in tourism projects (Rogerson, 2001, p.128). The mountain region follows the national trend - marginalization is widespread across the range of types and sizes of tourism establishments - life-style investment estates, larger tourism establishments; smaller B&Bs and self-catering; and camping and caravan facilities.

Played out in space, large-scale facilities frequently command the very desirable areas in close proximity to the entrances to the Mountain Park and in an extreme case, access to the entrance of the World Heritage Site is only possible through a gated estate. Except for rare instances of conscious intervention, communal areas are not integrated into the tourism economy of the mountain region.

Secondly, there is considerable concern that the cumulative impact of tourism facilities and associated infrastructure is undermining the qualities that defined the tourism attraction of the area in the first place – ironically, it is frequently the formal development process, involving larger, high impact projects, that tends to erode the unique character of the region that underpins its tourism product. Because of trends in the location of the large-scale tourism development, the impact is greatest near the entrances to the Mountain Park. Nevertheless, a wide range of tourism types impact upon landscape character.

These trends require careful management. As **Zurick (1992)** notes, modernization of remote and pristine venues can easily reach a point where the area loses its appeal to tourists. This is because there is often a cyclical pattern to the dynamics of tourism - after the initial exploratory, development and consolidation stages, stagnation sets in as the original attractions are supplanted by artificial ones, and the appeal of the area is lost.

The policy framework, within which these trends arise, is now examined.

5.4 Weaknesses in management of tourism development

Internationally, it is noted that there are differences in the way that the market and sustainability agendas relate to landscapes (**Primdahl and Swaffield, undated**): for example, in globallycompetitive agricultural and forestry practices. It is recognized that national and regional plans and policies ultimately have various impacts on landscape character and socio-economic marginalization. Locally, there are a number of factors that result in impacts. The following are pertinent to the study area.

Need for a clear and firm policy direction: The policy framework is deficient. Regarding the series of provincial policies for the uKhahlamba-Drakensberg, which included landscape concerns, the regional approach to a recreation spectrum of the earlier policies has weakened over time. Other important policies tend to be ambivalent: for example, Provincial tourism policy and municipal integrated plans, wherein the balance between tourism development and conservation of the landscape resource base is not always unequivocal. A clear position and long-term view of development in the public interest is lacking.

Therefore, spatial restructuring is overshadowed by the short-term actions of many private developers acting in their own interests – instead of steady, incremental improvement supported by conscious public investment in infrastructure, there is incremental erosion of the resource base and landscape character.

In light of this, the draft norms and standards provide a clear definition of the capacity of the landscape to accommodate tourism development.

Need to manage cumulative development: There is a breakdown in the application of the strategic intent of policies in daily decision making. Development management tends to be treated as a short term problem of development control, not a long term process of sustainable improvement.

Implementation of strategic concerns such as a regional gradation of physical development has tended be neglected over time and currently, with the tendency to view each application on its own merits – a process reinforced by municipal property rating that gains rates from development approvals irrespective of social and environmental costs.

This focus on the singular merits of development applications tends to ignore cumulative effects - a result of more than one development being built and is the combined effect of all developments, taken together. Cumulative impact of tourism facilities and infrastructure tends to erode the unique character of the region that underpins the tourism product, ironically, driven by the formal development process, frequently involving larger, high impact projects.

Therefore, the draft norms and standards are designed to address cumulative development.

Need for economic and socio-economic diversification: Diversification is fundamental to economic growth. Economic growth occurs in space and fundamentally, spatial diversification of tourism relies on a regional range of urban, rural and wild landscapes. However, the area as a whole is not fully diversified. As mentioned, pockets of development concentrate in choice locations such as the World Heritage Site entrances that are dominated by larger operators. On the other hand, the preconditions for a small tourism economy are not developed. For example, planning for small tourism is not integrated into a holistic development concept and therefore infrastructure requirements for small tourism enterprises are not developed.

A precondition for successful diversification is an understanding of the capacity of the landscape resource base across the region and the different types of tourism development it can accommodate. This underpins the draft norms and standards.

Need for special attention to management of wild areas: Breakdown of conscious diversification particularly impacts wilderness tourism. Because the wild qualities of the landscape are highly vulnerable, impact of larger tourism developments upon the wild character of places is considerable. In turn, this undermines the potential for development of small tourism systems based on the wilderness resource. The draft norms and standards address this issue in taking account of wild lands in capacity assessments.

Need for appropriate attitudes to landscape: Planning attitudes and tendencies profoundly influence the management of the landscape resource base. Unless properly conceived, tourism development can impact upon people's less tangible needs including the character of their landscape. However, the planning and development management response lies at the root of these problems. The draft norms and standards have provisions that address this issue.

Need for specific inclusion of landscape issues in plans and policies. In order for planning to contribute positively to the management of landscape character, landscape character issues must be explicitly set out in plans (**Kiepiel and Quinlan, 2000; Escott and Kiepiel, 2010**). This implies that norms and standards must talk to the integrated development plan/spatial development framework and the scheme as well as sector department plans, so that landscape character issues are explicitly included. Regarding spatial development frameworks, for example, **Dewar and Kiepiel (2012)** argues

that a most basic landscape character concern involves differentiation of urban, rural and wilderness landscapes across the region. Definition of urban edges is pivotal.

Need for a developmental approach to transportation planning: Currently, the tourism economy is widely reliant on private transport and conversely, underplays the economic development benefits of systems around public transport and non-motorized means of movement, which have wider societal use.

In order to obtain greatest benefit, it is critical that the tourism spaces, which are implicitly set up by the public-transportation route, are aligned with the potential of the tourism resource base. Secondly, various different activities have their own logical requirements in terms of access. Therefore, the more complex the accessibility surface, the greater the range of opportunities – in this case, potential tourism products.

This requires a complex, hierarchical network of access, in which different tourism products are supported by their relative need in terms of accessibility or inaccessibility. The success of the developmental approach depends on successful linkage of different orders and forms of movement: for example, linking higher order public transport with tracks and paths. Consequently, appropriate design is essential for release of the full economic potential of a tourism corridor.

The draft norms and standards assist in providing a concrete basis for aligning transportation infrastructure with the landscape capacity of tourism.

Need for stronger sector integration: Weak methodological integration in planning is ultimately detrimental to quality of life and regional identity (Kiepiel and Quinlan, 2000; Escott and Kiepiel, 2010). In situations where the interests of powerful sector departments dominate integrated planning, the performance of the whole may not be optimized although the performance of the part - the sector plan - may be maximized in terms of its internal logic. Integration requires compromises and trade-offs. The draft norms and standards should assist in sectoral integration, particularly regarding capital investment planning and economic development.

Consequently, one may conclude that these various policies and management practices are useful but inadequate. As a frequently inconsistent package, it tends towards laizzez-faire. An effective developmental framework for clear and firm regulation of inappropriate development is lacking.

The developmental consequences are unfortunate - Michael Porter's acclaimed research into competitive advantage supports the argument that <u>a laizzez-faire market does not maximize</u> <u>economic welfare</u> **(Konchak and Pascual, 2005).**

5.5 Good administration

Applications for tourism use and development in rural areas commonly call for depth and range of knowledge that covers a wide range disciplines – frequently, these applications are technically complex. In a context of scarce technical capacity, this is a burden on smaller, non-metropolitan municipalities that is particularly onerous.

In this context, these norms and standards put forward significant improvements in development administration of rural tourism developments. The following examples show how the draft norms and standards support of administrative requirements of the Act and the Spatial Planning and Land Use Management Act, 2013.

Clear and transparent: The rules of the game for processing of development applications related to landscape character and tourism are clearly set out and open to all.

Integrated: The system integrates a wide range disciplines and sector interests, providing a highly integrated approach to land use and land development. It also provides a geographic basis for spatial planning and monitoring of capital investment.

Promotes certainty: Because the norms and standards set out tourism capacity for all areas, potential developers are provided in advance with an indication of the types of tourism use and development likely to be condoned or refused, with high levels of certainty.

Practical and timeous: The practical system is not difficult to administer. The map and schedule provide tourism capacity of all areas. Because this product has considered the interests of a number of sectors and legal requirements (for example, regulations relating to cultural heritage), the speed of decision-making is likely to be accelerated considerably.

Spatial justice: As discussed, the draft norms and standards promote inclusion of people and areas formerly side-lined by the tourism economy. All traditional and other areas are included and the measures are responsive to geographic areas and scale of development.

Sustainability: The draft norms and standards are scaled to the administrative capacities of smaller rural municipalities, amongst others. Resource conservation and consistent land use in terms of environmental management instruments are inclusive considerations. Equitable land markets should be stimulated, because the tourism capacity of all areas has been clarified. The norms and standards promote land development in locations that are sustainable and limit urban sprawl. Integration of sectors, which is central to sustainable development, is promoted.

Efficiency: The integrated approach of the draft norms and standards optimizes use of existing resources and infrastructure. Negative impacts of tourism development are to be minimized. Development application procedures are efficient and streamlined.

The draft norms and standards set out a dynamic framework. Firstly, this implies that periodic revisions take place. Secondly, the landscape character delineations provide a framework for capturing local knowledge of different places – indigenous knowledge of heritage and planning significant: for example, traditional area plans. In turn, the landscape character assessment is a learning tool that empowers the public. Thirdly, the framework allows for expansion over time through ongoing inputs from development administration. It provides a framework for fine scale planning, expanding the steps in the hierarchy of landscape character assessment.

5.6 Clarification of mandates

Clarity is necessary on the mandates relating to the management of landscape character. This is provided in the draft norms and standards, as discussed under the issues, later in this report.

6. KEY ISSUES

The draft norms and standards pursue the aims of sustainable development. They require municipal implementation of the landscape character assessment of the specified area. This means that municipal tourism, municipal planning and development administration must take into account the landscape capacity for tourism development. The primary scheme mechanism involves special consent, in which approved tourism developments are subject to conditions that reflect the Provincial interest – conditions of approval are linked to the norms and standards. Province monitors and acts as necessary in the Provincial interest.

The following discussion identifies issues in the draft norms and standards that may require fuller explanation. The issues are discussed in accordance with the headings in the draft norms and standards (Appendix 1), although issues that are considered self-explanatory are not discussed.

6.1 Definitions

Tourism development: The norms and standards are directed at buildings (and associated infrastructure) that mostly relate to the hospitality industry, although exceptions include retail establishments and residential estates (in part or whole). Consequently, *tourism development* is denoted by the schedule of tourism categories or that which is substantially similar. These categories cover types of tourism currently occurring in the mountain region as well as the category 'hill town' that is novel to the region. High density, small foot-print hills towns have far less negative impact on the countryside than sprawling residential estates of suburban character. The latter lacks the benefits of urbanity and is widely regarded to be highly detrimental to the countryside (see, for example, Spatial Planning and Land Use Management Act, 2013, section 7(b)(vi)).

6.2 Background

Because the norms and standards are based on a landscape character assessment, a description of the landscape character areas and assessment of their tourism capacity are implicit. This implies that the norms and standards promote an inclusive tourism economy in a number of ways, as in the following examples:

- All landscape character areas have the capacity for some form of tourism development.
- A full range of rural tourism types (from trails to hill towns) may be accommodated in the study area, including areas under traditional or communal management.
- The schedule of tourism capacity of the landscape character areas shows the distribution of the landscape resource. A map of the spatial distribution of capacity promotes planning of tourism development: for example, a string of hill towns on a tourism corridor; or a trekking trail through wilder areas.
- Capacity allocation has regard for people's previous marginalisation in the tourism economy.

6.3 Intention

Municipal decision-making tends to favour short-term outcomes that can be at odds with the intention of sustainable development. In addition, sector departments require co-ordination. It is an unfortunate reality that unless the Provincial interest in landscape character management is legislated, the landscape character assessment is unlikely to be implemented, particularly with regard to larger, high-impact uses.

6.4 Mandates

Government is not the only entity that shapes landscape character, and may not be the biggest one, but it is the one that manages it and which the draft norms and standards target.

This section argues that landscape character is a Provincial interest and landscape character management is a development planning responsibility.

Powers and functions

The Constitution confers different powers and functions on different spheres of government¹. Each sphere of government must exercise its own powers or functions². Each sphere of government must exercise its own powers or functions alone³, except powers and function that are conferred on both national and provincial government⁴. National government is responsible for national planning, including the National Development $Plan^5$ and national Spatial Development Framework (SDF). National and provincial government are both responsible for "agriculture", including the preservation of agricultural land, "environment", including strategic environmental planning and environmental impact authorisation, "regional planning and development", including regional norms and standards and plans, "urban and rural development" and "tourism"⁶. Provincial government is responsible for "provincial planning"⁷, including the Provincial Growth and Development Plan and the provincial SDF. Municipal government is responsible for "building regulations", including the approval of building plans, "local tourism" and "municipal planning" including, the municipality's Integrated Development Plan (IDP), municipal SDF, land use scheme and approval of applications to amend its land use scheme, zone land, rezone land, grant consent in terms of its land use scheme, approve the development of land situated outside the area of a land use scheme, approve the subdivision of land, consolidation of land, notarial tying of adjacent land, township establishment and removal, amendment or suspension of restrictive conditions of title⁸.

Therefore, each sphere of government has to make a contribution: for example, Provincial government regarding Provincial planning and integration, Provincial norms and standards and tourism; Municipal government regarding zoning of land, consent for buildings and building plan approval.

Landscape character: A Provincial interest

Regarding landscape character management, the following elucidates the precise role of province, so that it will not intrude on the municipal role.

An important principle that helps define the level of detail of Provincial management is that decisions should be taken at the lowest level in keeping with efficiency and sound decision-making. Each higher level, therefore, should be concerned with fewer, more powerful actions. Use of this principle defines Provincial issues and informs the scope of Provincial management of landscape character.

As an example of the application of this way of thinking, one may ask whether Province can undertake landscape character assessment and monitoring. It is apparent that landscape character management is at least:

• An issue that affects the province as a whole;

- ² Habitat Council [12], [14] and [16] and Tronox KZN Sands [20] and [21])
- ³ Gauteng Development Tribunal [56] and Habitat Council [16]
- ⁴ Gauteng Development Tribunal [56]

¹ City of Johannesburg Metropolitan Municipality v Gauteng Development Tribunal and Others 2010 (6) SA 182 (CC) at [56], Minister of Local Government, Environmental Affairs and Development Planning, Western Cape v Habitat Council and Others v 2014 (4) SA 437 (CC) at [12] and Tronox KZN Sands (Pty) Ltd v KwaZulu-Natal Planning and Development Tribunal and Others (CCT 114/15) at [20]

⁵ Section 85(2) of the Constitution

⁶ Part A of Schedule 4 of the Constitution read with section 125(2)(a) and (b) of the Constitution ⁷ Part A of Schedule 5 of the Constitution read with sections 104(4)/(b)(ii) and 125(2)(a) of the Constitution

Part A of Schedule 5 of the Constitution read with sections 104(1)(b)(ii) and 125(2)(a) of the Constitution

⁸ Part B of Schedule 4 of the Constitution and Part B of Schedule 5 of the Constitution read with section 156(1)(a) of the Constitution

- Involves impacts which transcend district municipal or metro boundaries; and
- Involves resources the value of which exceeds the value to the locality in which they are primarily found: for example, wilderness areas.

Therefore, Province can, and should, undertake a systematic approach to landscape character assessment and monitoring in consultation with municipalities. This is also consistent with Schedule 4 Part A of the Constitution, which defines 'Regional planning and development' as a concurrent national and provincial competence (this is in line with the 'Agriculture' competency).

On the other hand, municipalities must apply and implement such landscape character assessments and utilize these assessments in municipal planning.

In turn, this implies that Province must monitor the provincial landscape and landscape character management of municipalities, and act in the Provincial interest as necessary.

Landscape character management: A planning function

South African legislation provides for the management of natural and cultural heritage as well as development planning (including spatial planning). However, the mandate for landscape character management requires clarity.

Landscape character is about the character of place. Because places constitute natural and cultural landscapes (even seemingly natural areas), environmental and heritage mandates inform the management of landscapes. However, **Isman (2002)**, as discussed, reminds us that landscape character is more than the sum of the parts: "the aesthetic aspect of the environment is the result and not the precondition or cause of good policy, a good economy and a good administration of the environment."

This suggests that landscape is a 'meta-organization of relationships among different systems' (Brunetta and Voghera, 2008) such as environmental and cultural systems. This implies that management of landscape, particularly landscape character, is correctly located within a holistic discipline such as planning. Clearly, **Dewar (1996:51)** defines the core function of planning: 'The non-negotiable kernel of the discipline is the management of the impact of human actions on the natural and cultural landscape.

Role of KwaZulu-Natal Dept. of Co-operative Governance & Traditional Affairs

Given that landscape character management is a planning function, KZN COGTA has an important role in landscape character management. This arises through the planning function as well as the coordination function of KZN COGTA, whose mission includes 'strengthen cooperation among all spheres of government'. KZN COGTA is centrally placed in the management of impacts upon the landscape and to address a fundamental cause of the problem, namely weak integration of sector departments. In addition, it has a pivotal role of municipal support.

Role of municipalities

Municipalities have responsibilities in the application and implementation of landscape character assessments through mechanisms such as the integrated development plan/spatial development framework, scheme, development application assessment, conditions of establishment, building plans approvals and conflict resolution.

Local government has a clear responsibility to protect and enhance the public good and the reasonable rights of individuals (**Dewar 2005**): for example, the regulatory injunctions contained in

the **Act** with regard to the environment. Following Dewar, it is noted that faced with potential conflicts relating to landscape character the local authorities' primary role is one of monitoring and regulation in an even-handed way that seeks to balance the needs of all affected parties. Restrictions on freedom of action should occur, but only on public good grounds. In turn, Province has a role in guiding decisions on restrictions.

However, **Dewar (2005)** argues that the more important reason for policy is the need to be proactive, regarding implementation of constitutional provisions affecting municipalities: for example, those relating to the environment, sustainable service provision, promotion of social and economic development and participative governance. One of the implications is that this reinforces the need for landscape character assessments to be implemented by local authorities.

Sector policies and guidelines

In addition to the area specific policies, there are sector specific policies and guidelines with which the draft norms and standards must engage: for example, policy regarding transportation and infrastructure.

Empowering legislation

The draft norms and standards are formulated under, and empowered by, the KwaZulu-Natal Planning and Development Act, 2008, (**the Act**). However, it is noted that section 10 of the Spatial Planning and Land Use Management Act, 2013, provides for Provincial norms & standards and monitoring.

6.5 Aims

Contextualization of the management of landscape character within the aims of sustainable development is entirely consistent with international practice: for example, the European Landscape Convention.

Given that landscape character management is a development planning matter, the definition of sustainable development set out in the Local Government: Municipal systems Act, 2000, is appropriate. Nevertheless, it is noted that the definition of sustainable development in the National Environmental Management Act, 1998, similarly refers to (a) integration of social, economic and environmental factors; and (b) ensuring that development serves present and future generations.

6.6 Policy position

Four issues are highlighted:

Firstly, a policy position serves to locate the norms and standards in a broader Provincial landscape management concern – part of a broader initiative involving a wide range of actors.

Secondly, a policy position serves as a declaration of intent, akin to a vision of the initiative. It also provides a fall-back position in the event of dispute regarding matters of detail.

Thirdly, infrastructure can make or break landscape character regionally or locally. There are important policy provisions in this regard. This concern is consistent with 'spatial quality', an overarching principle in the National Development Plan 2030 (discussed below).

Fourthly, management of cumulative development is a central concern of the draft norms and standards.

6.7 Guiding principles

Certain normative principles are set out in South African law, from which guiding principles for the norms and standards may be derived. These principles are set out in framework legislation such as the Constitution, Spatial Planning and Land Use Management Act, 2013, National Environmental Management Act, 1998; and related legislation such as the Biodiversity Policy and Strategy for South Africa: Strategy on Buffer Zones for National Parks (Government Gazette, 8 February 2012).

Parallels are seen in the National Development Plan 2030. Its overarching principles for spatial development include SPLUMA principles as well as 'Spatial quality', recognizing that 'the aesthetic and functional features of housing and the built environment need to be improved to create more liveable, vibrant and valued places'. Regarding provision of infrastructure in rural areas, the National Development Plan 2030 refers to the manner in which spatial planning can assist in judgements related to 'sensitivity to the differentiated nature of rural areas, with some areas justifying high levels of need and development potential'.

Therefore, an interpretation of these principles should be set out in the norms and standards. For example, regarding the equity focus, landscape policy cannot be separated from broader development concerns. In the South African context, landscape policy must support socio-economic integration and upliftment. Policy should be concerned with the needs of poorer people and SMMEs and the release of opportunities for them: for example, people's involvement in construction of the image of rural tourism through small business opportunities (tea-shops, overnight accommodation) on non-motorized trekking trails.

6.8 Goal

The norms and standards seek to manage landscape character, not preservation. Landscape sensitivity and capacity refer to a landscape's ability to accommodate change. Capacity reflects the idea of limits of acceptable change in relation to specific types of impacts. It concerns the ability of the landscape to accommodate different amounts of change or development of a specific type. **(CA and SNH, 2003).** Therefore, a key function of landscape management involves <u>accommodating change without fundamental change of the character</u> of the landscape. For example, the direction of change is toward a landscape that supports tourism, rather than a 'tourism landscape' - the latter involves a fundamental change.

The landscape character assessment, upon which the draft norms and standards are based, sets out a positive approach to guide development. It identifies the specific landscape characteristics that are sensitive to tourism development. From this, together with an appreciation of how these are valued, it provides an overall understanding of capacity. The results should help guide the right type and size of development to the right location to ensure that the key characteristics of the landscape are not adversely affected. A wide range of tourism developments are compatible, but this does not imply that anything goes anywhere. Following the *2001 White Paper on Spatial Planning and Land Use Management*, there is effectively a presumption in favour of planned development as opposed to a presumption against development.

6.9 Objectives

The first object is addressed at local government organs of state: for example, the local and district municipalities or the municipal appeals tribunals. It includes those mentioned in section 138(1) of the **Act**, which refers to Municipalities, the Appeal Tribunal and any other organ of state on which the power has been conferred to consider applications for the amendment of schemes, the subdivision an consolidation of land, the development of land outside the area of a scheme, the phasing or cancellation of an approved layout or the alteration, suspension or deletion of restrictions relating to land.

The second and third objectives refer address Province, namely, KZN COGTA. Objective two is a precondition for objective three.

6.10 Tourism capacity

The norms and standards provide a procedure for determining whether an area has the requisite capacity for a proposed tourism development.

First, the type of tourism inferred by the development proposal is determined.

Second, existing tourism uses are checked for lawfulness (and if unlawful, are subject to an application in their own right before the proposal is addressed).

Third, it is established whether tourism rights have previously been granted subsequent to the 2009 baseline. (As part of the landscape character assessment, all lawful tourism developments were then identified, providing a basis for further tourism development within the tourism capacity of the landscape).

Fourth, provided rights have not previously been granted, the development proposal is compared with the schedule of capacity to ascertain that it does not exceed capacity designated for the area in question. (If rights were previously granted after the baseline study, they must be taken into account in granting new rights so that capacity is not exceeded by a combination of previously-granted and proposed rights).

The schedule of capacity indicates the types of tourism a landscape character area may accommodate without exceeding the capacity of the area. The schedule sets out each area's capacity in an inclusive manner: for example, a capacity range of A-C means that the landscape character area has the capacity to accommodate all of the following:

- Tourism category A: Trail system.
- Tourism category B: One additional dwelling clustered within an existing traditional homestead or traditional farmstead.
- Tourism category C: Two additional dwellings clustered within an existing traditional homestead or traditional farmstead.

In other words, one trail system and three additional dwellings are possible for the landscape character area in this example.

The schedule of tourism categories shows a range of tourism types with increasing impact on landscape character from category A to category L.

It is noted that the tourism categories represent the following broad groups:

- Category A, a trail system, involves non-permanent overnight accommodation: for example, tents or rock shelters (that do not contain rock art).
- Categories B and C involve additional dwellings within existing settlement clusters (homesteads or farmsteads).
- Categories D to G involve tourism structures on new footprints. Unlike the following, one development type may be accommodated per *landscape character area*.
- Categories H to K are higher impact developments on new footprints. In this instance, one development type may be accommodated on the proposal's landscape character area so that it is the only such development in the proposal's *landscape character type*.
- Category L pertains to existing urban areas only.

This approach contains an inbuilt notion of management of settlement density. For example, while a tourism type from categories D to G may be accommodated per landscape character area, a higher-impact tourism type from categories H to K are accommodated on the basis on one per landscape character type, which is a larger unit of land.

As discussed, sprawl is a national concern and these draft norms and standards address the problem of sprawling tourism settlements in the countryside. For example, the most numerous tourism types of permanent structures that may be accommodated (categories B or C) are clustered developments. On the other hand, the highest impact tourism type (category K) permissible in the countryside is the small footprint (5 to 10ha), high density hill town, of which three possible locations have been found in the study area.

6.11 Use and development of land for tourism

In terms of their impact, it is also possible to group the tourism categories in relation to the kind of decision on the use and development of land for tourism.

The lowest impact categories (A, B and C) are free entry uses over and above the provisions of the scheme bylaws. However, the developer must notify the municipality of intention to develop for the monitoring purposes. Although the landscape character assessment builds in a range of concerns of affected sectors (e.g. environment, cultural heritage, and water), the norms and standards do not preclude a sector department from setting its own conditions or even refusing a proposal.

The remaining tourism categories in the countryside (D to K) may be permitted by consent, with conditions. This implies that the base zone is not changed and the integrity of resource-orientated zones (e.g. agriculture, conservation, and wetland zones) is maintained. The use of the consent procedure has a number of advantages such as these:

- Conditions of approval can, and must, be imposed (see below).
- Rezoning of rural properties from resource-related zones is prevented.
- Spontaneous spatial restructuring is not blocked because the property is not locked into a tourism zone. This implies that with the regularization of existing uses and the roll-out of schemes into rural areas, tourism zones are not used. (A parallel is found traditional rural settlements in traditional areas, which should be recorded as geo-referenced points in resource zones such as agriculture, only unless the settlement clusters are emerging towns identified in a capital investment framework).

6.12 Conditions of consent

Consent for tourism use and development is not given for a specific type of tourism but for 'tourism' as dealt with in the norms and standards. With this and other provisions, consent is fully linked to the norms and standards and hence the Provincial interest.

A distinctive and memorable landscape is a public good that calls for responsible management. This implies that the greater the potential impact of a proposal on this landscape, the greater the responsibility of the developer to protect, restore and enhance landscape character.

6.13 Incorporation into municipal integrated development plan and spatial development framework

Because the municipality is bound by its IDP/SDF, incorporation of landscape character management into these strategic documents, which include the municipal policy for land use management, is important.

As discussed, integrated planning is central to sustainable development. This implies that unless landscape character management is integrated with capital investment planning, sustainable development will remain a pipe-dream. Therefore, the draft norms and standards contain provisions such as the following that integrate landscape character management and capital investment planning:

- The landscape character areas provide the geographic reference for capital investment projects, which is shown in the spatial development framework.
- The spatial development framework has particular regard for the varying levels of accessibility across the region and the way that this relates to landscape character: for example, regionally, the principal road routes are of highest accessibility and are potentially the urban component of the region. Rural areas occur where accessibility falls off and the most inaccessible parts are the wildest. Therefore, coordination with transportation planning is critical to landscape character management.
- The map of tourism capacity shows patterns of higher and lower tourism capacity across the study area. It is therefore sensible to coordinate these patterns with appropriate levels of infrastructure: for example, a principal road route linking a string of hills towns, rural communities and Provinces; and trekking trail infrastructure for smaller tourism operators near the World Heritage Site.
- Public works programmes have a multi-purpose role that includes landscape restoration and improvement: for example, removal and management of excessive alien vegetation such as wattle as a pasture expansion programme in parts of the communal areas, which simultaneously achieves landscape objectives.

Clearly, these provisions apply to the local municipality and to the district municipality (as relevant to its functions).

6.14 Incorporation into the municipal scheme

Landscape character management policies and provisions must be carried forward in the municipal scheme. In addition, the norms and standards are formally linked to the scheme through incorporation of the specified area into the scheme.

6.15 Approval of building plans

Because certain types of tourism development do not need scheme approval, the stage of building plan approval of tourism developments is important in the management of landscape character.

6.16 Municipal record keeping

The local municipality and its record-keeping is crucial in monitoring landscape character impacts on the ground and in supporting the Provincial interest in landscape character management.

6.17 Provincial monitoring and review

A number of issues are involved here, which underpin the Provincial interest on landscape character.

Firstly, Province monitors landscape character change and sources of impact in the specified area. This includes monitoring landscape character management by organs of state and consequent impact on landscape character.

Secondly, because landscape character is a Provincial interest, Province is primarily responsible for record keeping in this regard. There are a number of aspects to this.

The first concerns the 2009 landscape character baseline. As discussed, this includes a record of tourism development at that time, against which subsequent changes in landscape character and in tourism development are measured.

The second regards monitoring of tourism development applications and notifications of free entry use, in order to determine the extent to which the tourism capacity of the area is being used up. Applications submitted are also recorded, in order to manage first come-first served applications.

The third aspect involves review of the landscape character assessment including the baseline and involves a review linked to the scheme revision; review at the request of organs of state if Province deems this to be in the public interest; or review requested by the private sector who carry the costs of the review.

In order to maintain objectivity and to remove potential perverse incentives from the decisionmaking system in which actual or perceived bias may arise with ad hoc appointment of consultants, Province draws upon a panel of landscape assessment professionals that have been set up to undertake reviews or, as discussed below, to make recommendations on applications that exceed capacity.

6.18 Provincial application

Because landscape character management is a Provincial interest, failure to act or comply with the norms and standards triggers the requirement for application to Province. The implication is that KZN COGTA must establish procedures for Provincial applications.

In effect, an application that exceeds tourism capacity challenges the landscape character assessment and by implication, calls for its review – again, the applicant carries the costs although Province appoints professionals to undertake the review.

An application that exceeds tourism capacity is also a potential expression of cumulative development. This means that the cumulative impacts of the application must be assessed. This involves assessing its potential impact combined with the existing or potential impacts eventuating from similar or diverse activities or undertakings in the region – precedent indicates that a 30 kilometre radius study area is appropriate for such purposes (see for example **Coates Associates, 2006**)

Finally, the onus to prove that the capacity-exceeding proposal is in the public interest lies with the applicant in the first instance. (This is a shift from the current tendency in which the organ of state is faced with the burden of defending the public interest against the developer).

6.19 General provisions

The general provisions reflect the Provincial interest in landscape character management. Regarding community involvement, the hierarchical nature of the landscape character assessment means that the assessment can be taken into fine-grain planning – landscape character assessment offers a geographic filing system that may be used to capture fine-grain interests and values of people-in-place.

REFERENCES

Brunetta, G. and Voghera, A. 2008.' Evaluating Landscape for Shared Values: Tools, Principles and Methods. *Landscape Research'. Vol. 33. NO. 1.*

http://keh.bf.jcu.cz/files/prednasky/Krajinn%C3%A1%20ekologie/prednasky_60001.pdf

The Countryside Agency and Scottish Natural Heritage. 2002. *Landscape Character Assessment: Guidance for England and Scotland.*

The Countryside Agency and Scottish National Heritage. 2003. *Topic Paper 6: Techniques and Criteria for Judging Capacity and Sensitivity.*

Countryside Character Network Workshop. 2005. LANDSCAPE CHARACTER AND BIODIVERSITY. The Countryside Agency.

Coates Associates. 2006. PART 3 - GUIDANCE ON LANDSCAPE AND VISUAL IMPACT ASSESSMENT -CUMBRIA WIND ENERGY SUPPLEMENTARY PLANNING DOCUMENT - CONSULTATION DRAFT

Dewar, D. 1996. 'The role of planning: Club Mykonos and a sense of Déjà vu.' *Town and Regional Planning No. 40.*

Dewar, D. 2005. 'A Conceptual Framework for the Formulation of an Informal Trader policy for South African Towns and Cities'. *Urban Forum.* Vol. 16, No. 1.

Dewar, D, and Kiepiel, J. 1997. *Guidelines for Regional Planning: A Primer*. Paper commissioned by the Provincial Government of KwaZulu-Natal.

Dewar, D, and Kiepiel, J. 2012. 'Spatial development frameworks on a broader scale: An integrative approach.' *Town and Regional Planning. No 61, Dec 2012.*

Escott, B. J. and Kiepiel, J. 2009. *The Landscape Characterisation of the KwaSani Municipality: Technical Report.* Report prepared for Department of Local Government and Traditional Affairs, KwaZulu-Natal, Pietermaritzburg. Report version 1.

Escott, B. and Kiepiel, J. 2010. *A planning assessment of the landscape character of KwaSani Municipality, South Africa.* Paper submitted to SAPI 2010 Conference.

Forster, C. 2007. SPECIFICATIONS AND METHODOLOGY for the ESTABLISHMENT OF THE BUFFER ZONE to the UKHAHLAMBA DRAKENSBERG WORLD HERITAGE SITE PARK. Draft final report prepared by Clive Forster, Development Management Services for Ezemvelo KZN Wildlife, Pietermaritzburg.

Isman (2002) in Wascher, D.M. (ed). 2005. European Landscape Character Areas – Typologies, Cartography and Indicators for the Assessment of Sustainable Landscapes. Final Project Report as

deliverable from the EU's Accompanying Measure project *European Landscape Character Assessment Initiative* (ELCAI), funded under the 5th Framework Programme on Energy, Environment and Sustainable Development (4.2.2), x + 150 pp.

Kiepiel, J.Z. and Escott, B.J. 2017. *Landscape Character Assessment: KwaSani Subregion*. KwaZulu-Natal Department of Co-operative Governance and Traditional Affairs commissioned study.

Kiepiel, J. and Quinlan, T.K.C. 2000. 'Bridging the Gap Between Research Planning in 'Sustainable Development' Projects: lessons from the Wild Coast', *Transformation*, 41, 33 – 54.

Konchak, W. and Pascual, U. 2005. *Converging Paradigms for Co-evolutionary Environmental Limit Discourse*. Environmental Economy and Policy Research Discussion Paper Series Number: 14.2005 Department of Land Economy UNIVERSITY OF CAMBRIDGE http://www.landecon.cam.ac.uk/RePEc/pdf/200514.pdf

Krige, E.J. 1988. The Social System of the Zulus. Shuter and Shooter. Pietermaritzburg.

Primdahl and Swaffield, undated. *Globalisation and rural landscape change - key concepts, development trends and some implications for policy.* <u>http://www.apdr.pt/siterper/numeros/rper20/20.5.pdf</u>

L. Quayle, I. Bredin, C. Pringle, G. Botha, R. Singh, D. Cox, S. Maseko, P. Human, A. Pillay. 2011. *Landscape characterization in Imbabazane Municipality*. Institute of Natural Resources Report No. 449/11. Prepared for Ezemvelo KZN Wildlife, Pietermaritzburg.

Rogerson, C.M. 2001. Tourism and Spatial Development Initiatives: The Case of the Maputo Development Corridor. *The South African Geographic Journal*. Vol. 83. No. 2.pp.124-136

Zurick, D. 1990. *Adventure travel and Sustainable Tourism in the Peripheral Economy of Nepal*. Annals of the Association of American Geographers. Vol. 82 No.4.

ABBREVIATIONS AND DEFINITIONS

CA and SNH	The Countryside Agency and Scottish Natural Heritage
GIS	Geographic Information System
KwaSani subregion	Jurisdictional area of 2009 KwaSani Local Municipality and adjacent areas of KZDMA43 outside the uKhahlamba-Drakensberg Park.
KZN COGTA	KwaZulu-Natal Department of Co-operative Governance and Traditional Affairs
Landscape	Human perception of the land conditioned by knowledge and identity

	with a place.
Landscape capacity	The extent to which a landscape is able to accommodate tourism development without key characteristics being adversely affected and the values attached to it being compromised.
Landscape character	A distinct, recognizable and consistent pattern of elements in the landscape that makes one landscape different from another, rather than better or worse. Particular combinations of geology, landform, soils, vegetation, land use, field patterns and human settlement create character.
Landscape sensitivity	The extent to which the character, including the visual character, of a landscape is susceptible to change brought about by tourism development.
Landscape value	The relative value that stakeholders attach to a landscape for a variety of reasons including scenic quality, perceptual aspects such as wildness, remoteness or tranquillity that contribute to a sense of place, and the presence and influence of conservation interests or special cultural associations.
LCA	Landscape Character Area
LCT	Landscape Character Type
MEC	Member of the Executive Council
Study area	Jurisdictional area of 2009 KwaSani Local Municipality and adjacent areas of KZDMA43 outside the uKhahlamba-Drakensberg Park.
SPLUMA	Spatial Planning and Land Use Management Act, 2013
The Act	KwaZulu-Natal Planning and Development Act, 2008
WHS	Maloti-Drakensberg Transfrontier Park World Heritage Site

APPENDIX 1

DRAFT PROVINCIAL PLANNING NORMS AND STANDARDS - MAP & PROVISIONS REGARDING TOURISM CAPACITY IN RELATION TO LANDSCAPE CHARACTER IN KWASANI SUBREGION Prepared by the KWAZULU-NATAL PLANNING & DEVELOPMENT ACT, 2008, NORMS AND STANDARDS STEERING COMMITTEE: PROTECTION & ENHANCEMENT OF THE CHARACTER OF KWAZULU-NATAL'S LANDSCAPES, 19 FEBRUARY 2018

EXECUTIVE SUMMARY

This document sets out norms and standards to regulate the impact of tourism development upon landscape character of the landscapes of a specified area in the uKhahlamba-Drakensberg region of KwaZulu-Natal.

Landscape character is identified as a Provincial interest and the KwaZulu-Natal Provincial Government is committed to ensuring that the landscape character of the specified area is protected, restored and enhanced. The goal of the norms and standards is:

To protect, restore and enhance the landscape character of the specified area by means of a system of landscape character management for that area that regulates the impact of tourism development upon landscape character.

Previously, Province undertook a landscape character assessment that related tourism capacity to the restoration, protection and enhancement of the landscape. These norms and standards direct implementation of the landscape character assessment, by means that include municipal integrated development plans and the scheme. Other departments and parastatals are also required to take account of landscape character (including visual effects) in their development plans. KwaZulu-Natal Department of Co-operative Governance and Traditional Affairs has a pivotal responsibility.

Key aspects of the norms and standards are:

- (a) A provincially consistent way of managing the impact of tourism that is simple and highly certain in application.
- (b) Based on a consistent approach to classification and assessment of landscape character, including an inventory to identify the tourism capacity of landscape character areas.
- (c) Co-operative management mechanisms to coordinate a range of management tools.
- (d) Injunctions to Provincial departments to urge that landscape character issues are taken into account.
- (e) Point of last recourse, whereby Province can act to achieve the policy goals.

DEFINITIONS

1. In these regulations, except if the context indicates otherwise:

The Act means KwaZulu-Natal Planning and Development Act, 2008 (Act No. 6 of 2008).

Buildings means structures, the carrying out of construction, engineering, mining or other operations on, under or over land, and a material change of any building or structure.

Cumulative impacts in relation to an activity, means the impact of an activity that in itself may not be significant but may become significant when added to the existing and potential impacts eventuating from similar or diverse activities or undertakings in the area;

Impact means the likely effects on landscape character or components due to a development proposal or change in land management. They can therefore affect the way in which the landscape is experienced. Impacts can be positive (beneficial) or negative (detrimental); and can also be cumulative.

KZN COGTA means KwaZulu-Natal Department of Co-operative Governance and Traditional Affairs.

Landscape means human perception of the land conditioned by knowledge and identity with a place.

Landscape capacity means the extent to which a landscape character type or landscape character area is able to accommodate tourism development without key characteristics being adversely affected and the values attached to it being compromised.

Landscape character means a distinct, recognizable and consistent pattern of elements in the landscape that makes one landscape different from another, rather than better or worse.

Landscape character area (LCA) means a single unique area and is a discrete geographical area of a particular identity.

Landscape character type (LCT) means a generic type of landscape that is relatively homogeneous in character, and consists of one or more landscape character areas.

Landscape sensitivity means the extent to which the character, including the visual character, of a landscape is susceptible to change brought about by tourism development.

Landscape value means the relative value that stakeholders attach to a landscape for a variety of reasons including scenic quality, perceptual aspects such as wildness, remoteness or tranquillity that contribute to a sense of place, and the presence and influence of conservation interests or special cultural associations.

Norms and standards means statutory instruments under Chapter 11 of Act.

Regulation in relation to this task, means the implementation of statutory prescriptions (under Chapter 11 of the Act) that govern:

- The administration of planning and development in terms of the Act or successors in title;
- Linked statutory instruments; and
- The actions of KwaZulu-Natal Provincial Government, including statutory bodies.

Tourism development means "Buildings" for tourism purposes as contained in **Annexure B** or substantially similar.

INTRODUCTION

Background

- 2. Landscape character is fundamental to people's existence. For example, sense of place is associated with intangible benefits in the psychological and cultural realms, while the memorable image of place underpins the resource base of rural tourism, with tangible economic benefit.
- 3. In the UKhahlamba-Drakensberg region, pressures of tourism development call for management of landscape character upon which it is based. Promotion of economic development in a landscape of high sensitivity is a challenge and landscape character management informs the management of change in a balanced way.

- 4. Moreover, preconditions for a small tourism economy are not developed. For example, planning for small tourism is not integrated into a holistic development concept and therefore infrastructure requirements for small tourism enterprises are not developed. However, landscape character management assists in identifying the regional capacity of such systems.
- 5. Therefore, landscape character assessment is a powerful tool for the management of tourism development in the region.

Intention

6. A landscape character assessment was undertaken by KZN COGTA for an area that approximated the 2009 KwaSani municipal area of jurisdiction and parts of the neighbouring district management area that fell outside of the Protected Area. These norms and standards intend to take forward that work in the management of tourism development.

Mandate

- 7. Management of landscape character is a Provincial interest and the responsibility of KwaZulu-Natal Department of Co-operative Governance and Traditional Affairs that is responsible for regional planning and must assist municipalities and Provincial Departments in implementing and monitoring landscape character management.
- Provisions of the Act include provincial planning and development norms and standards. Accordingly, provincial planning and development norms and standards are prescribed in order to guide municipal decision-making in relation to landscape character management, with particular reference to the following section of the Act –
 - (a) 136(a) schemes;
 - (b) 136(c) certain types of land use, development, subdivision or consolidation of land;
 - (c) 136(d) the use, development, subdivision or consolidation of land within a specified area within the Province.

A POINT OF REFERENCE

Aims

9. The South African Constitution includes provisions for sustainable development, the aims of which are set out in the Local Government: Municipal Systems Act 32 of 2000:

'development' means sustainable development, and includes integrated social, economic, environmental, spatial, infrastructural, institutional, organizational and human resources upliftment of a community aimed at-

- (a) improving the quality of life of its members with specific reference to the poor and other disadvantaged sections of the community; and
- (b) ensuring that development serves present and future generations.'

Policy position

- 10. The following position guides an approach to the formulation of the norms and standards:
 - (a) The importance of landscape is affirmed.

- (b) Change is inevitable, but the nature, scale and pace of change is reducing quality and diversity of landscapes.
- (c) Province should and can guide processes of change in ways that improve quality of life, yet ensuring that the character, uniqueness, distinctiveness and diversity of landscapes are restored, protected and enhanced.
- (d) Local involvement is essential. However, a policy framework is required to facilitate local involvement.
- (e) Future generations are entitled to inherit and enjoy landscapes at least as rich as those which now exist. Local needs and quality of life improvements can be met in achieving this.
- (f) This implies an integrated approach to understanding of, and protection, restoration and enhancement of, the landscape as a whole as well as for specific measures related to landscapes of special significance, as a key part of sustainable development.
- (g) Local economic development must involve the use of local resources and skills to satisfy local needs.
- (h) Development plans must specifically include landscape character issues: for example, the protection of tourism potential; restoration of landscape character through land improvement programmes and *Working For Water*; landscape enhancement though rural markets and regional trekking trails; and urban design of public capital investment.
- (i) Municipalities must be assisted with implementation and utilization of landscape character assessments and evaluations, and landscape design guides.
- (j) Community involvement must be fostered in landscape management processes such as landscape character assessment, evaluation, visioning and implementation, which must be linked to planning and land use management processes.
- (k) Particular attention must be given to the urban design of rural villages, urban expansion and emerging towns through measures such as the following:
 - i. Defining categories of settlements with urban qualities through regional planning, capital investment planning and demarcation of settlement edges.
 - ii. Local visions for settlements and rural landscapes.
 - iii. Urban design considerations in rural settlement planning through means such as village design statements and architectural prototypes.
- (I) Cumulative impacts must be addressed.
- (m) Spatial integration of public capital investment must occur at the regional, municipal, site, layout, precinct and street scales.
- (n) Professional associations of Planners and related professions, and landscape managers such as traditional authorities and municipalities must be informed of landscape issues, and public awareness raised.
- (o) Administration and enforcement of planning legislation must be enhanced in landscapes of special significance through intergovernmental cooperation with national environmental protection agencies.
- (p) Landscape management of special public landscape assets such as state dams and scenic routes must be addressed.
- (q) Special landscapes of provincial significance must be demarcated and managed accordingly.
- (r) Landscape character as the resource base of rural tourism must be managed accordingly.
- (s) Training of departments and municipalities in landscape management is necessary.

- (t) This requires attention to the protection, restoration and enhancement of landscape in all relevant legislation and government policies and programmes, notably those that relate to:
 - i. Integrated development plans and spatial development frameworks, noting the need for planning and policy guidance on the subject of landscape.
 - ii. Schemes.
 - iii. Alterations and additions to infrastructure, including roads, and community facilities.
 - iv. Agriculture, including forestry, and tourism.
 - v. Education and training and provision of information at all levels.
 - vi. Resourcing provincial and local bodies concerned in such work.

Guiding principles

- 11. In addition to the abovementioned aims, certain principles of relevance to landscape character management are set out in law. These principles are set out in framework legislation such as the Constitution; Spatial Planning and Land Use Management Act, 2013 (Act No 16 of 2013); National Environmental Management Act, 1998, (Act No 107 of 1998); and related legislation such as the Biodiversity Policy and Strategy for South Africa: Strategy on Buffer Zones for National Parks (Government Gazette, 8 February 2012). The following are particularly pertinent to this task:
 - (a) *More equitable*, to ensure human wellbeing and ensure access by people previously disadvantaged by unfair discrimination. Allocation of tourism capacity in communally managed lands has regard for people's prior exclusion from the tourism market.
 - (b) More generative, to ensure a greater range of opportunities, activities and experiences are generated in relation to landscape character, tourism and related services. Capacity allocation has regard for small tourism operators.
 - (c) *More compact* and less sprawling towns and villages sprawl which profoundly undermines landscape character.
 - (d) More accessible municipalities, particularly to international and local users of public transport and non-motorized transport. Landscape character assessment identifies corridors of tourism potential.
 - (e) *More local distinctiveness and strength of place*. This is central to the management of landscape character including visual effects.
 - (f) *More differentiated* municipalities, with greater diversity and range of tourism and landscape conditions regionally, i.e. across an entire municipality.
 - (g) More co-operative approach in landscape character management.
 - (h) *More just* administrative processes, involving administration of development that is clear, fair and reasonable.

GOAL

12. To protect, restore and enhance the landscape character of the specified area by means of a system of landscape character management for that area that regulates the impact of tourism development upon landscape character.

SPECIFIED AREA

13. The Norms and Standards apply to the area whose outer boundary is specified in Annexure A.

OBJECTIVES FOR THE SPECIFIED AREA

- 14. **Objective One:** Local government organs of state must apply a landscape character assessment of the sensitivity of landscape character types to, and capacity for, different categories of tourism development, in order to regulate the impact of tourism development upon the landscape character.
- 15. Objective Two: KZN COGTA must monitor and review landscape character management.
- 16. **Objective Three:** In the event of local government inaction or approval of tourism development that exceeds landscape capacity, KZN COGTA must take action in the Provincial interest.

MEASURES

17. Landscape character and visual effects are managed by regulating proposals for tourism use and development with the aid of a schedule that shows the capacity of landscape character areas for categories of tourism.

TOURISM CAPACITY

- 18. The following rules apply in determining whether an area can entertain a development proposal without exceeding the capacity of the area for tourism development:
 - (a) The type of a tourism development represented by the development proposal is determined: Interpretation of the tourism category of a tourism development proposal must be substantially in accordance with the table of tourism categories (Annexure B) and in recognition of the impact of the proposal on landscape character and visual effects.
 - (b) Tourism rights that have been granted subsequent to the baseline (including the regularization of unauthorized or unregistered development) are determined. Free entry uses for a property provided for in the scheme bylaws are ignored in this determination.
 - (c) The proposal may be supported provided that:
 - i. The type of a tourism development represented by the development proposal does not exceed the maximum capacity provided by the schedule (**Annexure C**); and
 - ii. The type of a tourism development represented by the development proposal has not previously been granted (as determined in section **18(b)** above).
- 19. The schedule of tourism capacity (Annexure C) is applied as follows:
 - (a) Tourism category A: This provides for one trail system per farm portion or traditional ward (*isigodi*).
 - (b) Tourism category B: This provides for one additional tourism dwelling clustered within an existing traditional homestead; or traditional farmstead (i.e. the farm buildings associated with the historic farm portion, which exceeds 20 hectares in size).
 - (c) Tourism category C: This provides for two additional tourism dwellings clustered within an existing traditional homestead; or traditional farmstead (i.e. the farm buildings associated with the historic farm portion, which exceeds 20 hectares in size).
 - (d) Tourism category D, E, F or G: This provides for one specified development category per defined landscape character area. Applications are dealt with on a first come-first served

basis. Applicants must ensure that their applications proceed timeously, with reasonable regard for the interests of other affected applicants.

- (e) Tourism category H, I, J or K: This provides for one specified development category per defined landscape character type. Applications are dealt with on a first come-first served basis.
- (f) Tourism category L: Subject to the scheme provisions within the urban areas of Himeville or Underberg.

USE AND DEVELOPMENT OF LAND FOR TOURISM

- 20. The following provisions are applicable for use or development of land for the following categories of tourism (**Annexure B**):
 - (a) Tourism Categories A, B and C: These are Freely Permitted uses and subject to notification of the municipality for its monitoring purposes.
 - (b) Tourism Categories D, E, F, G, H, I, J and K: These are Consent uses that may be permitted subject to conditions.
 - (c) Tourism Category L: Approval of these urban uses are subject to the urban component of the scheme i.e. the area within a defined urban edge that has been approved by KZN COGTA.
- 21. Approval for tourism use and development of any category may be subject to conditions.
- 22. These regulations do not exempt an applicant or owner from obtaining other required approvals for any tourism category.
- 23. The proposal must be compatible with the municipality's scheme policy on landscape character management.

CONDITIONS OF CONSENT

- 24. Outside of urban areas, tourism zones must not be adopted but consent may be granted.
- 25. If rights are granted by consent for the use and development of land for tourism, the following conditions, amongst others, must be specified:
 - (a) Consent is granted for "tourism as set out in the norms and standards";
 - (b) Consent is subject to the norms and standards;
 - (c) Consent is subject to the municipal policy on landscape character management;
 - (d) Consent is subject to landscape management obligations tailored to the proposal. The greater the rights granted, the more onerous are the obligations regarding the protection, restoration and enhancement of landscape character including visual character.

INCORPORATION INTO THE MUNICIPAL INTEGRATED DEVELOPMENT PLAN AND SPATIAL DEVELOPMENT FRAMEWORK

- 26. The municipality must adopt a policy on landscape character management.
- 27. The municipality must include a landscape character vision for the specified area, to which all municipal business units must comply.

- 28. The landscape character areas must be used as geographic references for the capital investment framework.
- 29. The schedule (**Annexure C**) and map of tourism capacity must inform the formulation of the capital investment framework including transportation planning.
- 30. The schedule (**Annexure C**) and map of tourism capacity must be included in the land use management guidelines.
- 31. The municipality must adopt policy to be included in the scheme, which defines obligations associated with tourism development rights. The greater the rights granted, the more onerous the obligations regarding the protection, restoration and enhancement of landscape character including visual character.

INCORPORATION INTO THE MUNICIPAL SCHEME

- 32. The specified area, stated to be subject to these regulations, must be indicated on the scheme map(s).
- 33. While recognizing the Provincial interest in landscape character management, the municipality must adopt policy to be included in the scheme regarding the regularization of existing uses that impact upon landscape character.

APPROVAL OF BUILDING PLANS

34. Building plan approvals for tourism development (and associated infrastructure) are conditional upon compliance with the provisions regarding tourism capacity.

MUNICIPAL RECORD KEEPING

- 35. The municipality must keep a public record of notifications of free-entry uses and of applications received, granted and refused of all categories of tourism use and development, including formal recognition of existing uses.
- 36. KZN COGTA must be notified by the municipality with five working days of its notification of free-entry use or municipal decision on tourism applications.

PROVINCIAL MONITORING AND REVIEW

- 37. KZN COGTA must monitor the specified area regarding:
 - (a) Landscape character change;
 - (b) Landscape character management by local government;
 - (c) Landscape management of sector departments and parastatals.
- 38. KZN COGTA must keep a public record of the landscape character baseline, and adjustments thereof, of the specified area as well as changes in landscape character of the specified area. The information must be held in hardcopy and electronic format, including geographic information systems in accordance with the Spatial Data Infrastructure Act, 2003.

- 39. KZN COGTA must monitor applications for the change of use or development of land for tourism in the specified area. KZN COGTA must identify applications that exceed the landscape capacity and accordingly call for a Provincial application (**section 44** below).
- 40. KZN COGTA must keep an up-to-date public record of notifications of free-entry uses and of applications received, granted and refused of all categories of tourism use and development, including formal recognition of existing uses, in the specified area. The information must be held in hardcopy and electronic format, including geographic information systems in accordance with the Spatial Data Infrastructure Act, 2003.
- 41. KZN COGTA must review, and amend as necessary, the landscape character assessment of the specified area in accordance with the Spatial Data Infrastructure Act, 2003. The review must coincide with the scheme revision or at any other time as necessary in the public interest.
- 42. Local government organs of state may request KZN COGTA to review the landscape character assessment of the specified area as necessary in the public interest.
- 43. Private or non-governmental parties may request KZN COGTA to review the landscape character assessment of the specified area, in which case the costs of the review must be paid on request to KZN COGTA who will appoint independent professionals with specialization in landscape character assessment to undertake the work.

PROVINCIAL APPLICATION

- 44. In the event of local government failure to act, or failure to comply, in terms of these regulations on applications for changes of use, development of land or building applications for tourism, KZN COGTA must call for an application to Province.
- 45. The fee for the Provincial application referred to in **section 44** above must include costs of review of the landscape character assessment of an area with a radius of 30 kilometres from the centre of the proposed development, in which case the costs of the review must be paid on application to KZN COGTA who will appoint independent professionals with specialization in landscape character assessment to undertake the work.
- 46. KZN COGTA must require all potential developers seeking developmental rights outside of the formal urban areas to undertake analysis to prove that their proposal is in accordance with these regulations and to demonstrate the public benefits of the proposal. If these cannot be shown, new rights must not be granted.

GENERAL PROVISIONS

- 47. KZN COGTA must:
 - (a) Undertake and promote landscape character assessments.
 - (b) Require all local authorities to implement landscape character management, in order to determine where categories of tourism development should and should not go within their areas of jurisdiction.

- (c) Assist municipalities with implementation and utilization of landscape character assessments and evaluations, and landscape design guides.
- (d) Foster community involvement in landscape management processes such as landscape character assessment, evaluation, visioning (e.g. local visions for settlements and rural landscapes) and implementation.
- (e) Ensure that administration and enforcement of planning legislation is enhanced in designated landscapes of special landscape value through intergovernmental cooperation with national environmental protection agencies.
- 48. National, Provincial and district and local municipal development plans, policies and development management shall seek to protect and enhance landscape character. Development plans of municipalities, sector departments and parastatals must specifically include landscape character issues.

LEGAL EFFECT

- 49. Municipalities, Appeal bodies and any other organ of state on which the power has been conferred to approve integrated development plans or to consider applications for building plans, the amendment of schemes, the subdivision and consolidation of land, the development of land outside the area of a scheme, the phasing or cancellation of an approved layout or the alteration, suspension or deletion of restrictions relating to land must make decisions in conformity with provincial norms and standards.
- 50. Provincial organs of state are bound by the norms and standards.

STRINGENCY

51. More stringent norms and standards may be applied to the specified area.

RELATED NORMS AND STANDARDS

52. There are no related Provincial norms and standards.

DOCUMENTS AND MATERIALS

- 53. The following documents or materials may assist in the interpretation of the norms and standards:
 - (a) Kiepiel, J.Z. and Escott, B.J. 2017. Landscape Character Assessment: KwaSani Subregion. KwaZulu-Natal Department of Co-operative Governance and Traditional Affairs commissioned study.

ADOPTION AND AMENDMENT DATES

54. (To be inserted.....)

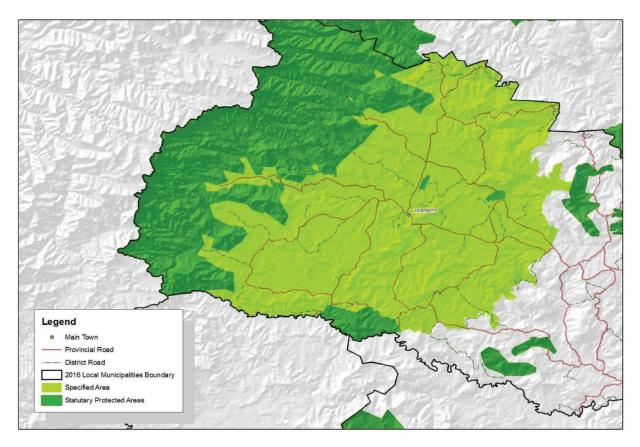
PUBLIC ACCESS TO THE NORMS AND STANDARDS

55. List of places where copies thereof must be available to the public:

(To be specified (electronic and hard copy).....)

ANNEXURE A: OUTER BOUNDARY OF THE SPECIFIED AREA

The outer boundary of the specified area map reference (KZN COGTA......) is available



in GIS format.

ANNEXURE B: TABLE OF TOURISM CATEGORIES

TOUDIEN									
TOURISM	EXAMPLE	FRAGMENTED OWNERSHIP		¥			ш		ES
OATEOORT		SHI		r bu	0.00	В.	L RI	LN	URI
		ie R	LH ION	° S	LEFIC		NGI -	NGE	UCT
		PWN DWN	HEIGHT CHANGE	MASS or bulk	TRAFFIC CHANGE	LAND USE CHANGE	INFRA- STRUCTURE CHANGE	FOOTPRINT CHANGE	STRUCTURES
		10	10			10		20	
A. Trail-related	Hiking trail.								~
impermanent	 Small rustic camp sites with access on foot only. 								ar) es
structures.	 No permanent structures. 								, nu
	· No permanent structures.								l ts t
									Temporary structures (tents,
В.	Existing farm or umuzi								
Homestead/far	accommodation.Additional dwelling within existing								ent s.
mstead	farmstead or umuzi envelope.								Ine
accommodatio	('Granny flat').								Permanent structures.
n – additional									er tru
dwelling.									പ്ര
C.	Additional 2 dwellings within								
Farmstead/ho	existing farmstead or umuzi								
mestead	envelope.								
expansion									
within existing									
envelope.									
DISTURBED FOOTF	PRINT:	I	I		1		1	I	
D.	Hiking hut on trail.								
Supplementary	Single fishing cottage.								
tourism without									
new roads									
E.	Small campsite with ablution block								
Supplementary	and lapha.						New roads		
tourism with	Single-building B & B up to 5						Ž 8		
new roads	bedrooms.						_		
new roads	• 10 people.								
F. Small	Backpackers hostel.								
tourism.	 Community tourism centre (e.g. 								
tourisin.	Mweni).								
	Country house, guest farm.								
	One cluster of up to 10 units.								
0.0	• 40 people.								
G. Reserves	Game farms and eco-tourism, private game reserve - Up to 10 units								
and game	private game reserve - Up to 10 units or 60 beds.								
farms	 60 people. 								
H. Retail	Restaurants, arts and crafts								
outlets	markets, shops and workshops.								
I. Medium	• 11-30 units								
tourism	Hotel over 60 beds.								
Countern	Camping and caravan park.								
	120 people.								
J. Large tourism	• 31 – 50 units								
	Large resort development & large facilities o g. golf course								
	facilities e.g. golf course. • Time-share.								
	 200 people. 								
	NERSHIP: URBAN, SUBDIVISION, SECTION	AL TITI	E, SHA	AREBI	OCK:				
K. Hill towns	10ha high density 3 story pedestrian								
	– 500 units.								
L. Suburban.	Gated estates, residential estates.								
	 Themed estates – golf-, equestrian-, eco-estates or retirement. 								
	 New towns, theme parks, casinos. 								

Note: Impact upon landscape character increases from Tourism Category A to Tourism Category L.

ANNEXURE C: SCHEDULE OF TOURISM CAPACITY

A map (*KZN COGTA N&S DRAFT 19 FEBRUARY 2018*) of the tourism capacity of the landscape character types and landscape character areas of the specified area is available in GIS format.

LCT	LCA	CAPACITY	LCT	LCA	CAPACITY	LCT	LCA	CAPACITY
1	280	A-C	8	208	А	15	301	A-C
1	281	A-C	8	240	А	15	336	А
1	286	A-B	8	370	A-C	15	380	A-C
1	287	A-B	8	411	A	15	381	А
1	528	A-C	8	586	A	15	412	A-C
2	256	A	9	363	А	15	466	A-C
2	636	A	9	364	A-C	15	489	А
2	638	A	9	365	А	15	532	A-C
3	257	A-H	9	366	A-C	15	541	А
3	478	A-H	9	372	A-C	15	571	A-L
3	479	A-H	9	525	А	15	572	A-C
4	25	A-C	9	526	A-C	15	573	А
4	261	A	10	250	А	15	582	A-C
4	295	A	10	359	A-C	15	650	A-C
4	634	A-C	10	360	А	16	123	А
4	635	A-C	10	361	A	16	124	A-F
5	258	A-D	10	529	A	16	127	A-C
5	259	A-D	11	273	A-C	16	131	А
5	262	A	11	274	A-E	16	132	А
5	272	A-D	11	275	A-E	16	134	А
5	344	A-D	11	276	A-C	16	135	A-D
5	552	A	11	277	A	16	136	А
5	553	A	11	278	A	16	137	A-C
5	655	A-D	11	285	А	16	138	А
6	15	A	11	321	A-C	16	139	A-C
6	16	A	12	248	A-C	16	140	A
6	254	A-J	12	249	A-C	16	204	А
6	255	A-J	12	302	A-C	16	205	А
6	308	A-K	12	317	A-C	16	206	A
6	309	A-H	12	318	A-C	16	207	A-C
6	310	A-H	12	319	A-C	16	329	A-C
6	315	A	12	322	A-C	16	333	A-C
6	316	A-H	12	335	A-C	16	376	A-C
6	345	A-K	12	534	A-C	16	377	A
6	465	A	13	304	A-E	16	401	A
6	535	A	13	305	A-C	16	402	A
6	554	A-H	13	320	A-C	16	403	A
6	555	A-H	14	298	A-C	16	404	A
6	556	A	14	303	A-C	16	405	A
6	260	A-K	14	306	A-C	16	414	A-F
7	263	A-C	14	368	A-C	16	483	A-C
7	279	A-D	14	369	A	16	530	A
7	307	A	14	544	A-C	16	644	A
7	367	A-C	14	581	A-C	17	65	A-E
7	371	A	14	583	A-C	17	66	A-E
8	27	A	14	584	A	17	67	A-E
8	59	A	15	58	A-L	17	68	A-E
8	60	A	15	299	A-C	17	69	A-E
8	70	A	15	300	A-C	17	71	A-E

LCT	LCA	CAPACITY	LCT	LCA	CAPACITY	LCT	LCA	CAPACITY
17	72	A-E	20	325	A	26	169	A-G
17	78	A-C	20	326	A	26	170	A-C
17	125	A-F	20	327	A-D	26	175	A-C
17	126	A-F	20	328	A	26	194	A-C
17	128	A-F	20	334	A	26	220	A-H
17	133	A-F	20	378	A	26	222	А
17	141	A-E	20	379	A	26	223	A-G
17	142	A-E	20	531	A	26	231	А
17	143	A-F	21	500	A	26	385	A-C
17	144	A-F	21	504	A	26	386	A-C
17	407	A-E	21	507	A-C	26	387	A-D
17	487	A-C	21	521	A	26	389	A-C
17	569	A-E	21	524	A	26	390	A-G
17	570	A-E	22	8	A	26	391	A-G
17	594	A-C	22	10	A	26	392	A-G
17	596	A-C	22	46	A-I	26	395	A-C
18	37	A	22	490	A-I	26	396	A-C
18	92	A	22	491	A	26	397	А
18	93	A-F	22	492	A	26	428	A-H
18	95	A	22	493	A-G	26	430	A-G
18	96	A	22	494	A-G	26	467	A-D
18	97	A-C	22	495	A	26	473	A-D
18	98	A	22	496	A	26	565	A-C
18	99	A	22	497	A	26	610	A-C
18	100	A	22	506	A	26	611	A-G
18	101	A	22	508	A	26	614	A-G
18	102	A-C	22	540	A-I	26	616	A-C
18	111	A	22	574	A	27	50	A-G
18	130	A	22	589	A	27	51	А
18	400	A-B	22	648	A	27	52	A
18	406	A	23	451	A-K	27	53	A-C
18	484	A	24	55	A	27	54	A
18	485	A-C	24	239	A-G	27	238	A
18	486	A	24	296	A	27	498	A-G
18	488	A-C	24	373	A	27	499	A-C
18	590	A	24	409	A	27	536	A-G
18	649	A	24	410	A	28	1	A-F
19	94	A-D	24	471	A-D	28	5	A-C
19	145	A	24	476	A	28	6	A-C
19	203	A	24	585	A	28	28	A-C
19	452	A	24	641	A-F	28	29	A-C
19	454	A-D	25	533	A-D	28	56	A-C
19	455	A-C	25	576	A	28	61	A-C
19	456	A	25	577	A	28	62	A
19	459	A-D	25	578	A	28	234	A-C
19	547	A-D	25	579	A-D	28	235	A-C
19	624	A-H	25	580	A-C	28	236	A-C
20	323	A-D	26	115	A-C	28	237	A-F
20	324	A-D	26	164	A	28	515	A-E

LCT	LCA	CAPACITY	LCT	LCA	CAPACITY	LCT	LCA	CAPACITY
28	519	A-C	31	151	А	32	121	А
28	520	A-F	31	209	А	32	122	А
28	522	A-H	31	210	А	32	156	А
28	523	A-C	31	211	А	32	157	А
28	566	A-C	31	212	A	32	158	A
28	567	A-E	31	213	A	32	159	A
28	568	A-C	31	214	A	32	161	A
28	587	A	31	224	А	32	162	А
28	588	A-C	31	225	А	32	163	А
29	47	А	31	226	A-C	32	165	A
29	48	A-E	31	233	А	32	166	А
29	49	A-G	31	408	А	32	167	А
29	63	A-G	31	450	Α	32	168	А
29	64	A-G	31	457	Α	32	171	А
29	501	A	31	460	A	32	172	A
29	501	A	31	461	A	32	173	A
29	503	A	31	510	A	32	174	A
29	505	A	31	512	A	32	176	A
29	509	A-H	31	513	A-C	32	177	A
29	511	A	31	517	A	32	178	A
29	514	A-J	31	518	A	32	179	A
29	516	A	31	539	A	32	180	A
29	646	A	32	2	A	32	181	A
30	85	A	32	3	A	32	182	A
30	86	A-D	32	4	A	32	183	A
30	87	A-D	32	11	A	32	184	А
30	88	А	32	12	Α	32	185	А
30	89	A-D	32	13	A	32	186	А
30	90	A	32	14	А	32	187	А
30	91	A	32	22	А	32	188	А
30	453	A	32	23	А	32	189	А
30	458	А	32	24	А	32	190	А
30	462	A-D	32	30	A	32	191	A
30	475	A-C	32	31	А	32	192	А
31	42	A	32	32	A	32	193	A
31	43	A	32	33	A	32	195	A
31	44	A	32	34	А	32	196	А
31	73	А	32	38	А	32	197	А
31	74	A	32	39	A	32	198	А
31	75	A	32	40	А	32	199	А
31	76	A	32	110	A	32	200	А
31	77	A	32	112	A	32	201	A
31	79	A	32	113	A	32	202	A
31	80	A	32	114	A	32	218	A
31	81	A	32	116	A	32	219	A
31	82	A	32	117	A	32	221	A
31	83	A	32	118	A	32	232	A
31	84	A	32	119	A	32	241	A
31	150	A	32	120	A	32	242	A

LCT	LCA	CAPACITY	LCT	LCA	CAPACITY	LCT	LCA	CAPACITY
32	243	Α	32	382	Α	33	153	A-C
32	244	A-C	32	383	A	33	154	A-C
32	245	А	32	384	A	33	155	A-C
32	246	А	32	388	А	33	160	A-C
32	247	А	32	394	А	33	424	A-C
32	251	А	32	399	А	33	425	A-G
32	252	Α	32	415	А	33	426	A-G
32	253	A	32	429	A	33	427	A-C
32	264	A	32	433	A	33	431	A-C
32	265	A	32	464	A	33	432	A-C
32	266	A	32	472	A	33	434	A-C
32	267	A-C	32	477	A	33	435	A-C
32	268	A	32	480	A	33	436	A-G
32	269	A	32	481	A	33	437	A-G
32	270	А	32	527	A	33	438	A-C
32	282	А	32	545	А	33	469	A-C
32	283	A	32	546	A	34	35	А
32	284	А	32	549	A	34	36	А
32	288	A	32	550	A	34	103	A
32	289	A	32	551	A	34	104	A-C
32	290	A	32	557	A	34	105	A-C
32	291	A	32	558	A	34	106	A
32	292	A	32	559	A	34	107	A
32	293	A	32	560	A	34	108	A-C
32	294	A	32	561	A	34	109	A
32	330	A	32	562	A-G	34	152	A
32	331	A	32	563	A	34	229	A
32	332	A	32	564	A	34	230	A
32	337	A	32	591	A	34	398	A
32	338	A	32	592	A	34	416	A
32	339	A	32	597	A	34	417	A
32	340	A	32	598	A	34	418	A
32	341	A	32	600	A	34	419	A
32	342	A	32	601	A	34	420	A
32	343	A	32	625	A	34	421	A-C
32	348	A	32	626	A	34	422	A-C
32	349	A	32	627	A	34	423	A
32	350	A	32	628	A	34	441	A
32	351	A	32	629	A	34	442 E 4 9	A-K
32 32	352	A	32 32	630 631	A	34	548	A
32	353 354	A	32	631 632	A A	34 34	599 602	A-C A-C
32		A				34	602	
	355	A	32	633	A		603	A
32	356	A	32	637	A	34 34	604 605	A
32 32	357	A	32 32	639 651	A	34 34	605 606	A
32	358	A	32	651	A	34	606 607	A
	362	A		652	A		607	
32	374	A	32	653	A	34	609	A
32	375	A	32	654	A	34	612	A-C

LCT	LCA	CAPACITY	LCT	LCA	CAPACITY	LCT	LCA	CAPACITY
34	615	A-C	36	620	A-G	37	413	A-D
34	617	A	37	7	A	37	537	A
34	643	A-C	37	9	A	37	538	A-D
35	228	A-C	37	17	A	37	542	A-C
35	393	A	37	18	A	37	575	A
35	642	A	37	19	A	37	613	A-D
36	147	A-C	37	20	A	37	640	A-D
36	148	A-C	37	21	A	37	645	A-G
36	149	A-G	37	26	A	37	647	A-G
36	215	A	37	41	A-D	38	129	A
36	444	A	37	45	A-F	38	227	A
36	445	A-C	37	57	A-D	38	593	A
36	446	A	37	271	A-C	38	595	A
36	447	A	37	297	A-D	40	146	A
36	448	A-C	37	311	A	40	443	A-C
36	449	A	37	312	A-C	40	618	A-G
36	463	A	37	313	A-C	40	619	A-H
36	482	A-H	37	314	A-C	40	621	A-G
36	543	A	37	346	A-C	40	622	A
36	608	A-H	37	347	A-C	40	623	A-G

PROVINCIAL NOTICE 98 OF 2018



UMVOTI MUNICIPALITY

Notice is hereby given in accordance with section 24 of the Municipal Finance Management Act, Act 56 of 2003 read together with section 75A of the Municipal Systems Act, act 32 of 2000 and section 14 of the Municipal Property Rates Act, Act 6 of 2004 as amended that council by resolution has assessed and approved the Rates and Tariffs as follows:

UMVOTI MUNICIPALITY : RATE TARIFFS FOR 2018/2019 FINANCIAL YEAR

Number	Category of Property	Cents in the Rand Value
1	Residential	1.75(ONE POINT SEVEN FIVE)
2	Sectional Title	1.75(ONE POINT SEVEN FIVE)
	Residential	
3	Commercial	2.59 (TWO POINT FIVE NINE)
4	Industrial	1 .75(ONE POINT SEVEN FIVE)
5	All agricultural	0.44(ZERO POINT FOUR FOUR)
6	Communal Property	0.44(ZERO POINT FOUR FOUR)
7	Communal Property	0.44(ZERO POINT FOUR FOUR)
	Associations	
8	Institutional	1 .75(ONE POINT SEVEN FIVE)
9	National Monuments	1 .75(ONE POINT SEVEN FIVE)
10	Municipal	1 .75(ONE POINT SEVEN FIVE)
11	Public Benefit	0.44(ZERO POINT FOUR FOUR)
	Organizations	
12	Public Service	0.44(ZERO POINT FOUR FOUR)
	Infrastructure	
13	Special Purpose	1.75(ONE POINT SEVEN FIVE)
14	State owned	2.59 (TWO POINT FIVE NINE)
15	Place of Worship	1.75(ONE POINT SEVEN FIVE)
16	Properties leased by	1 .75(ONE POINT SEVEN FIVE)
	the Municipality	

ASSESSMENT OF RATES 2018/2019

The following rates rebates shall be granted on the assessed rates

	UNICIPALIT	Y : RATES RELI	EF FOR	THE FINANC	IAL YEAR 20	<u>18/2019</u>
Category of Property	Category of Owner	Impermissible in terms of S17 of the MPRA	Rebate	Reduction in value before rating	Exemption from Rates	Phasing In Discount of rates in terms of section 21
Residential		R15,000 reduction before rating		R60,000		
Sectional Title Residential		R15,000 reduction before rating		R60,000		
Agricultural and small holdings			20%			
Institutional					100%	100% discount of the assessed rates
National Monuments					100%	
Municipal					100%	
Public Benefit Organizations					100%	
Public Service Infrastructure		The first 30% of the value			100%	
Place of Worship		100%				
Owners of Property registered as Indigents		100%				
Owners of property registered as		60%				

Pensioners (R6000 income limit ,			
unlimited			
Market value)			

TARRIFF OF CHARGES

All Municipal Tariff of charges has been amended and will lie open for inspection at the office of the Municipal Manager, Budget and Treasury Office, Municipal Web Site and the Library together with the 2018/2019 Capital and Operating budget, during office hours 08:00 am to 16:30 from Monday to Friday.

Rates will be levied in 12 equal installments commencing with the July 2018 billing with the final installment being raised in **June 2019**.

All accounts are due and payable within 12 days from date of account and interest will be raised on all outstanding amounts at a rate of 1.5% per month. Disconnection will follow thereafter and the onus is upon the consumer to ensure that accounts are paid by due date as council does not accept any responsibility of warning notices not being delivered prior to disconnection.

Prepaid clients who goes into arrears with their rates and refuse accounts will be blocked from purchasing any prepaid electricity until their accounts are fully settled.

MRS TN NGIBA MUNICIPAL MANAGER P.O. BOX 71 NOTICE NO: 4282 GREYTOWN, 3250

This gazette is also available free online at www.gpwonline.co.za

PROVINCIAL NOTICE 99 OF 2018

KWA-ZULU NATAL NATURE CONSERVATION BOARD

THIS IS A CORRECTION GAZETTE NOTICE FOR THE KZN PROVINCIAL GAZETTE 1518 PROCLAMATION 4 OF 9 OCTOBER 2015

Provincial Gazette 1518 Proclamation 4 of 9 October 2015 declared the **Beaumont Nature Reserve** in terms of section 23(1) of the National Environmental Management: Protected Areas Act 57 of 2003.

Proclamation 4 of 9 October 2015 is hereby amended by the:

- a) Substitution of the words "Vooruitsigt" with the words "Vooruitzigt"; and
- b) Insertion of the words "as shown in SG Diagram number 12/1880" directly after the words "Title Deed T19981/2010".

KWA-ZULU NATAL NATURE CONSERVATION BOARD

THIS IS A CORRECTION GAZETTE NOTICE FOR THE KZN PROVINCIAL GAZETTE 1054 NOTICE NO. 184 OF 19 NOVEMBER 2013

Provincial Gazette 1054 Notice 184 of 19 November 2013 declared the **Clairmont Nature Reserve** in terms of section 23(1) of the National Environmental Management: Protected Areas Act 57 of 2003.

PN 184 of 19 November 2013 is hereby amended by the:

- a) Substitution of the words "Clairmont Nature Reserve" with the words "Clairmont Mountain Nature Reserve";
- b) Insertion of the words "a part of" directly before the words "Lot S";
- c) Insertion of the words "and with the parts comprising the nature reserve shown in SG Diagram 81/2013" directly after the words "as per the schedule attached here with";
- d) Substitution of the words "FT" with the words "FS";
- e) Substitution of the words "in extent 358.003 (Three five eight comma zero zero three)" and the words "measuring 358.003" with the words "with the nature reserve measuring 358.0003";
- f) Substitution of the words "in extent 446,4116 (Four four six comma four one one six)" and the words "measuring 446.4116" with the words "with the nature reserve measuring 122.5154";
- g) Substitution of the words "in extent 400,9678 (Four zero zero comma nine six seven eight)" and the words "measuring 400.9678" with the words "with the nature reserve measuring 223.1954";
- h) Substitution of the words "in extent 460,8184 (Four six zero comma eight one eight four)" and the words "measuring 460.8184" with the words "with the nature reserve measuring 199.1832";
- i) Substitution of the words "in extent 202,3758 (Two zero two comma three seven five eight)" and the words "measuring 202.3758" with the words "with the nature reserve measuring 41.3774";
- j) Substitution of the words "Lot S 90" with the words "a part of the Remainder of Lot S 90";

- k) Substitution of the words "Lot S 91 of the Farm No. 12669" with the words "Lot S 91 of the Farm No. 5173";
- Deletion of the words "SG Diagram No. M11", "SG Diagram No. M10", "SG Diagram No. M12" and "SG Diagram No. M2".

THIS IS A CORRECTION GAZETTE NOTICE FOR THE KZN PROVINCIAL GAZETTE 552 NOTICE NO. 4 OF 17 FEBRUARY 2011

Provincial Gazette 552 Notice 4 of 17 February 2011 declared the **Gelijkwater Mistbelt Nature Reserve** in terms of section 23(1) of the National Environmental Management: Protected Areas Act 57 of 2003.

PN 4 of 17 February 2011 is hereby amended by the:

- a) Deletion of the words ", with Mondi Limited assigned as the management authority"; and
- b) Substitution of the words "Title Deed T25904/1990" with the words "Title Deed 14816/2015".

KWA-ZULU NATAL NATURE CONSERVATION BOARD

THIS IS A CORRECTION GAZETTE NOTICE FOR THE KZN PROVINCIAL GAZETTE 1522 PROCLAMATION 6 OF 9 OCTOBER 2015

Provincial Gazette 1522 Proclamation 6 of 9 October 2015 declared the **Nambiti Private Game Reserve** in terms of section 23(1) of the National Environmental Management: Protected Areas Act 57 of 2003.

Proclamation 6 of 9 October 2015 is hereby amended by the:

- a) Substitution of the words "remainder of the Farm Woodlands No. 18078, registration division GS, province of KwaZulu-Natal, as appears in SG Diagram No. 1189/2008, held under title deed T22092/2009, in extent 3719,8228 (three thousand seven hundred and nineteen comma eight two two eight) hectares" with the words "part of the Remainder of the Farm Woodlands No. 18610, registration division GS, province of KwaZulu-Natal, as appears in SG Diagram No. 307/2013, held under Consolidated Certificate of Title T16223/2014, measuring in extent 3683,8655 hectares, with the part being declared measuring 3677,4652 hectares as the declaration excludes the properties previously known as Portion 5 of the Farm Woodlands No. 17773 (shown at the letters b2, d2, e2, f2 in SG Diagram 307/2013 and measuring 4,5663 hectares) and Portion 1 of the Farm Elephant Rock No. 18095 (shown at letters Z1, g2, h2, A2 in SG Diagram 307/2013 and measuring 1,8340 hectares).;
- b) Substitution of the words "thee" with the words "three";

- c) Substitution of the words "Undivided remainder of portion 6 of the Farm Driefontein No. 1092 (which excludes the undivided lodge site number 21)" with the words "Remainder of Portion 6 of the Farm Drie Fontein No. 1092";
- d) Insertion of the words "held by Title Deed number T22105/2009" directly after the words "SG Diagram No. 1133/42,".
- e) Substitution of the words "Undivided remainder of portion 8 of the Farm Driefontein No. 1092 (which excludes the undivided lodge sites numbered 22 and 23), registration division GS, province of KwaZulu-Natal, as appears in SG Diagram No. 18/48, in extent 393,8796 (three hundred and ninety three comma eight seven nine six) hectares" with the words "A part of the Remainder of Portion 13 of the Farm Drie Fontein No. 1092, registration division GS, province of KwaZulu-Natal, as appears in SG Diagram No. 302/2013, held under Consolidated Certificate of Title T16226/2014, measuring in extent 376,9156 hectares, with the part being declared measuring 371,3207 hectares, as the declaration excludes the property previously known as Portion 11 (of 8) of the Farm Drie Fontein No. 1092 (shown at the letters a, b, d, e, f, g in SG Diagram 302/2013 and measuring 5,5949 hectares)"; and
- f) Substitution of the words "Undivided remainder of portion 4 of the Farm Kleine Fontein No. 1263 (which excludes the undivided lodge sites numbered 24 and 25), registration division GS, province of KwaZulu-Natal, as appears in SG Diagram No. Vol208F03, in extent 311,9548 (three hundred and eleven comma nine five four eight) hectares" with the words "A part of Portion 18 of the Farm Kleine Fontein No. 1263, registration division GS, province of KwaZulu-Natal, as appears in SG Diagram No. 304/2013, held under Consolidated Certificate of Title T16236/2014, measuring in extent 313,8297 hectares, with the part being declared measuring 311,2061 hectares, as the declaration excludes the property previously known as Portion 17 (of 4) of the Farm Kleine Fontein No. 1263 (shown at the letters a, b, d, e, f in SG Diagram 304/2013 and measuring 2,6236 hectares)".

THIS IS A CORRECTION GAZETTE NOTICE FOR THE KZN PROVINCIAL GAZETTE 1054 NOTICE NO. 182 OF 19 NOVEMBER 2013

Provincial Gazette 1054 Notice 182 of 19 November 2013 declared the **Ncandu Private Forest and Grassland Reserve** in terms of section 23(1) of the National Environmental Management: Protected Areas Act 57 of 2003.

PN 182 of 19 November 2013 is hereby amended by the:

- a) Substitution of the words "Deed of Transfer No. T9222/1998" with the words "Title Deed Number T37234/2004";
- b) Substitution of the words "Deed of Transfer No. T9220/1998" with the words "Title Deed Number T1752/2006";
- c) Substitution of the words "Deed of Transfer No. T32058/95" with the words "Title Deed Number T51581/2006";

- d) Substitution of the words "Deed of Transfer No. T9222/1998" with the words "Title Deed Number T37484/2005";
- e) Substitution of the words "SG Diagram No. 33661" with the words "SG Diagram No. SV825F29";
- f) Substitution of the words "SG Diagram No. SR 34794" with the words "SG Diagram No. GV310F3";
- g) Substitution of the words "SG Diagram No. 33691" with the words "SG Diagram No. SV831F82";
- h) Substitution of the words "Tresspass" with the words "Trespass";
- i) Substitution of the words "The farm Steep Glen" with the words "The Remainder of the Farm Steep Glen"; and
- j) Substitution of the number "227.0740" with the number "226.0491".

THIS IS A CORRECTION GAZETTE NOTICE FOR THE KZN PROVINCIAL GAZETTE 1522 PROCLAMATION 8 OF 9 OCTOBER 2015

Provincial Gazette 1522 Proclamation 8 of 9 October 2015 declared the **Red Desert Nature Reserve** in terms of section 23(1) of the National Environmental Management: Protected Areas Act 57 of 2003.

Proclamation 8 of 9 October 2015 is hereby amended by the:

 a) Substitution of the words "held under deeds of title T14531/1976 and" with the words "held under Deed of Partition Transfer number".

KWA-ZULU NATAL NATURE CONSERVATION BOARD

THIS IS A CORRECTION GAZETTE NOTICE FOR THE KZN PROVINCIAL GAZETTE 1522 PROCLAMATION 10 OF 9 OCTOBER 2015

Provincial Gazette 1522 Proclamation 10 of 9 October 2015 declared the **Roosfontein Nature Reserve** in terms of section 23(1) of the National Environmental Management: Protected Areas Act 57 of 2003.

Proclamation 10 of 9 October 2015 is hereby amended by the:

- a) Substitution of the words "Remainder of Erf 3993 Westville" with the words "Remainder of Portion 6 of Erf 2369 Westville, held by Title Deed number T2043/1996 and Erven 2180, 2181, 2182, 2212, 2213 and 2214 Westville all held by Title Deed number T511/1922";
- b) Insertion of the words "all together measuring" directly before the words "in extent of 101, 2705";
- c) Substitution of the words "Portion 27" with the words "A part";

- d) Substitution of the words "Erf 6147 Queensburgh" with the words "Portion 15 of Erf 1409 Queensburgh held by Title Deed number T24905/1983, Portion 44 of Erf 1408 Queensburgh held by Title Deed number T22298/1985, Remainder of Erf 4363 Queensburgh held by Title Deed T1075/1985, Remainder of Erf 4508 Queensburgh held by Title Deed number T3327/1985 and Portion 1 of Erf 4508 Queensburgh held by Title Deed number T10349/1985"; and
- e) Insertion of the words "all together measuring" directly before the words "in extent of 12, 2111".

THIS IS A CORRECTION GAZETTE NOTICE FOR THE KZN PROVINCIAL GAZETTE 552 NOTICE NO. 2 OF 17 FEBRUARY 2011

Provincial Gazette 552 Notice 2 of 17 February 2011 declared the **Hilton College Nature Reserve** in terms of section 23(1) of the National Environmental Management: Protected Areas Act 57 of 2003.

PN 2 of 17 February 2011 is hereby amended by the:

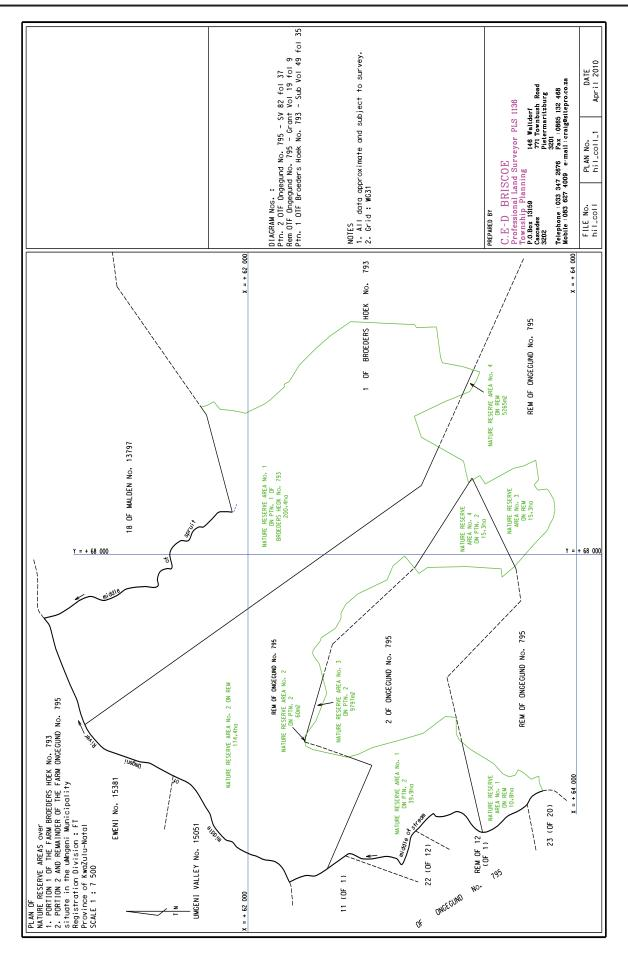
- a) Insertion of the words "and with the parts comprising the nature reserve shown in the attached Diagram
 'A'" directly after the words "as per the Schedule attached here with";
- b) Insertion of the words "a part of" directly before the words "Portion 1", "Portion 2" and "Remainder of";
- c) Deletion of the words "found in SG diagram T972/879", "measuring 200.4 hectares", "found in SG diagram T6/886", "measuring 56.1857 hectares", "found in SG diagram G795/847", "measuring 201. 03 hectares" and "in extent";
- d) Insertion of the words "the parts comprising the nature reserve shown in SG diagram 1711/2010, measuring 200.4451 hectares" directly after the words "T6687/1943, and";
- e) Insertion of the words "the parts comprising the nature reserve shown in SG diagrams 1712/2010, 1714/2010, 1716/2010 and 1718/2010, together measuring 56.197 hectares" directly after the words "Portion 2 of the Farm Ongegund No. 795, situate in the Umngeni Local Municipality, Registration Division FT, KwaZulu-Natal Province, held by Title Deed No. T2217/1932, and"; and
- f) Insertion of the words "the parts comprising the nature reserve shown in SG diagrams 1713/2010, 1715/2010, 1717/2010 and 1719/2010, together measuring 201. 1163 hectares" directly after the words "Remainder of the Farm Ongegund No. 795, situate in the Umngeni Local Municipality, Registration Division FT, KwaZulu-Natal Province, held by Title Deed No. T2217/1932, and".

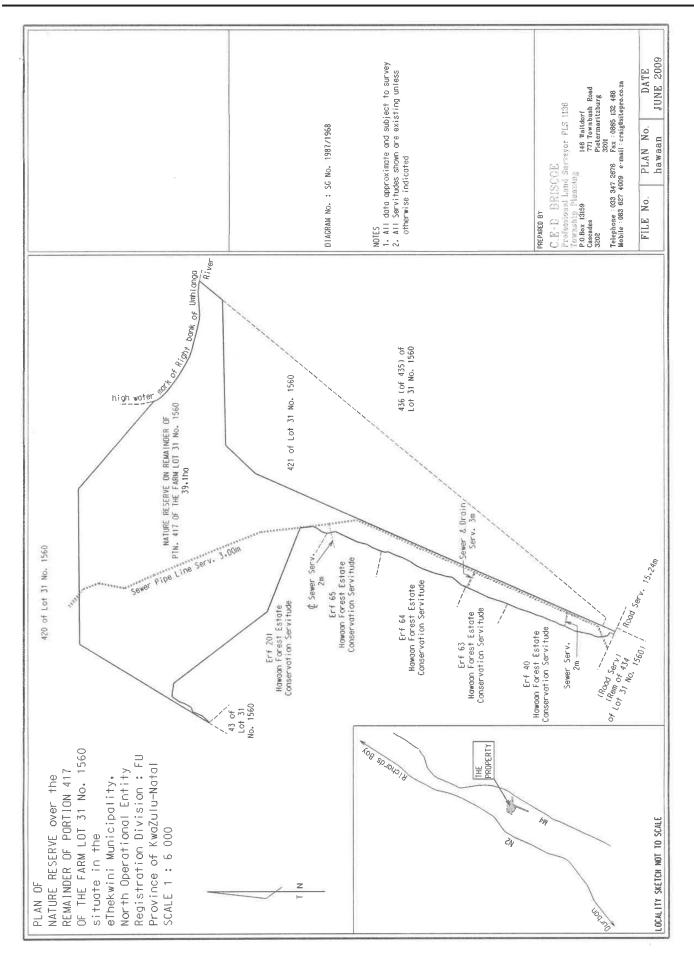
KWA-ZULU NATAL NATURE CONSERVATION BOARD

THIS IS A CORRECTION GAZETTE NOTICE FOR THE KZN PROVINCIAL GAZETTE 1522 PROCLAMATION 15 OF 9 OCTOBER 2015 Provincial Gazette 1522 Proclamation 15 of 9 October 2015 declared the **Hawaan Forest Estate Nature Reserve** in terms of section 23(1) of the National Environmental Management: Protected Areas Act 57 of 2003.

Proclamation 15 of 9 October 2015 is hereby amended by the:

- a) Substitution of the words "in extent 63,5357 (Sixty Three comma Five Three Five Seven) hectares" with the words "with the nature reserve comprising 39.1 hectares as depicted in the diagram attached at 'B' hereto"; and
- b) Deletion of the words "and depicted on Diagram SG No. 1987/1968".





			transport Department: Transport Province of KwaZulu-Natal			GAZETTE LGKZNG19-2018- AUG REGION: ALL
1)	Ар	plication N	Number: APP0092432	2)	Gazette Number: LG	KZNG19-2018-AUG
3)	ID As:	NO . 69112	AVOCA-HILLS DUFFS ROAD TAXI	4)	Applicant Address: NO 7 DUNN PLACE MONTCLAIR 4001	
5)	Existing Licence Holder: NOT APPLICABLE6)Existing Licence Holder Address: NOT APPLICABLEID NO. NOT APPLICABLENOT APPLICABLE					
7)	Ту	pe of appli	cation: NEW OPERATING LICENCE	8)	Operating Licence N	umber: NOTAVAILABLE
9)	Ve	hicle Type	: MINIBUS	10)	1 X 15 (SEATED) + 0	(STANDING)
11)	Re	gion: GRE	ATER NORTH			
12.1		TURN RIG	OCA HILLS QUARRY HEIGHTS DR. LEF GHT TO P577 BECOMING R102, TURN LI LEFT INTO PANDORA STREET, AND PR	EFT INTO	PHOENIX HIGHWAY,	RIGHT INTO PARTHETON
12.2		QUARRY UMGENI F TURN RIG	OCA HILLS DR LEFT QUEEN NANDI DR HEIGHTS TURN RIGHT TO QUEEN NAN ROAD TURN LEFT TO ARGYLE ROAD TI GHT INTO FISHER STREET, INTO ALBEF REET AND PROCEED TO THE RANK AN	IDI DR. TU URN RIGH RT STREE	RN RIGHT TO NORTH T TO BRICKHILL ROA I LEFT INTO CARLIST	I COAST ROAD, JOIN D JOIN POINT ROAD
12.3		AVOCA H	ILLS - CITY MARKET VIA DUFFS ROAD/	QUARRY I	HEIGHT.	
		AROUND COAST R STREET,	OCA HILLS DR LEFT QUEEN NANDI DR ON QUARRY HEIGHTS DRIVE TURN RI OAD, JOIN UMGENI ROAD JOIN SOLDIE RIGHT INTO VICTORIA STREET, LEFT I STREET, LEFT INTO GREY STREET AN	GHT TO Q ERS WAY, NTO FIELE	UEEN NANDI DR. TUF RIGHT INTO QUEEN S STREET, INTO ALBE	RN RIGHT TO NORTH STREET INTO ALBERT ERT STREET, LEFT INTO
12.4		TURN RIG	JARRY HEIGHTS DR LEFT QUEEN NAND GHT P577 RIGHT M25/ KWAMASHU HIGI DIERS WAY TURN RIGHT TO LEOPOLD ARY ROAD, RIGHT CARLISE STREET, R	HWAY JOII	N NORTH COAST ROA TURN RIGHT TO WAF	AD JOIN UMGENI ROAD RWICK AVENUE,
		RETURN FROM GR ABOVE.	ROUTE: REY STREET TAXI RANK INTO LEPOLD :	STREET A	ND PROCEED AS PEI	R THE DESCRIBED

			transport Department: Transport Province of KwaZulu-Natal			GAZETTE LGKZNG19-2018- AUG REGION: ALL			
1)	Ар	plication N	Number: APP0092435	2)	Gazette Number: LG	KZNG19-2018-AUG			
3)	Applicant: TF GCABA ID NO. 6610265307082 Association: AVOCA-HILLS DUFFS ROAD TAXI ASSOCIATION				4) Applicant Address: BLOCK C ROOM 93 B DALTON MENS HOSTEL 4001				
5)					Existing Licence Hol NOT APPLICABLE	der Address:			
7)	Ту	pe of appli	cation: NEW OPERATING LICENCE	8)	Operating Licence N	umber: NOTAVAILABLE			
9)	Ve	hicle Type	: MINIBUS	10)	1 X 15 (SEATED) + 0	(STANDING)			
11)	Re	gion: GRE	ATER NORTH						
12.1		TURN RIG	OCA HILLS QUARRY HEIGHTS DR. LEFT QU GHT TO P577 BECOMING R102, TURN LEFT LEFT INTO PANDORA STREET, AND PROCI	INTO	PHOENIX HIGHWAY,	RIGHT INTO PARTHETON			
12.2		QUARRY UMGENI F TURN RIC	OCA HILLS DR LEFT QUEEN NANDI DRIVE HEIGHTS TURN RIGHT TO QUEEN NANDI D ROAD TURN LEFT TO ARGYLE ROAD TURN GHT INTO FISHER STREET, INTO ALBERT S REET AND PROCEED TO THE RANK AND R	OR. TU RIGH TREE	RN RIGHT TO NORTH T TO BRICKHILL ROA T LEFT INTO CARLIST	I COAST ROAD, JOIN D JOIN POINT ROAD			
12.3		AVOCA H	ILLS - CITY MARKET VIA DUFFS ROAD/QUA	RRY	HEIGHT.				
	FROM AVOCA HILLS DR LEFT QUEEN NANDI DRIVE RIGHT QUARRY HEIGHTS DR TURN AROUND ON QUARRY HEIGHTS DRIVE TURN RIGHT TO QUEEN NANDI DR. TURN RIGHT TO NORTH COAST ROAD, JOIN UMGENI ROAD JOIN SOLDIERS WAY, RIGHT INTO QUEEN STREET INTO ALBERT STREET, RIGHT INTO VICTORIA STREET, LEFT INTO FIELD STREET, INTO ALBERT STREET, LEFT INTO CARLISE STREET, LEFT INTO GREY STREET AND PROCEED TO THE RANK AND RETURN.								
12.4	2.4 FROM QUARRY HEIGHTS DR LEFT QUEEN NANDI DRIVE RIGHT JOIN AVOCA HILLS DR TURN RIGHT P577 RIGHT M25/ KWAMASHU HIGHWAY JOIN NORTH COAST ROAD JOIN UMGENI ROAD JOIN SOLDIERS WAY TURN RIGHT TO LEOPOLD STREET TURN RIGHT TO WARWICK AVENUE, CENTENARY ROAD, RIGHT CARLISE STREET, RIGHT INTO GREY STREET AND PROCEED TO THE TAXI RANK.								
		RETURN FROM GR ABOVE.	ROUTE: EY STREET TAXI RANK INTO LEPOLD STR	EET A	ND PROCEED AS PER	R THE DESCRIBED			

	transport Department: Transport Province of KwaZulu-P	Natal	GAZETTE LGKZNG19-2018- AUG REGION: ALL		
1)	Application Number: APP0094781	2)	Gazette Number: LGKZNG19-2018-AUG		
3)	Applicant: DL MFEKA ID NO. 5309255292088 Association: HIGHFLATS TAXI ASSO	4) DCIATION	Applicant Address: P O BOX 282 HIGHFLATS KWAZULU NATAL 3306		
5)	Existing Licence Holder: NOT APPLI ID NO. NOT APPLICABLE	ICABLE 6)	Existing Licence Holder Address: NOT APPLICABLE		
7)	Type of application: NEW OPERATIN	NG LICENCE 8)	Operating Licence Number: NOTAVAILABL	.E	
9)	Vehicle Type: MINIBUS TAXI	10)	1 X 9-16 (SEATED) + 0 (STANDING)		
,	Region: SISONKE				
12.1	 HIGHFLATS TO DURBAN FROM HIGHFLATS TAXI RANK, TURN LEFT INTO R612 AND PROCEED TO PARK RYNIE, LEFT INTO N2 AND PROCEED TO DURBAN, ENTERING DURBAN ALONG THE (M4) SOUTHERN FREEWAY, TURN LEFT INTO MOORE ROAD AND PROCEED TO RANK 100A IN SYDNEY ROAD AND RETURN TO HIGHFLATS TAXI RANK AS FOLLOWS: FROM SYDNEY ROAD TAXI RANK, RIGHT INTO CANBERRA ROAD OR MC DONALD ROAD, RIGHT INTO GALE STREET AND PROCEED AS PER ROUTE 1 IN THE OPPOSITE DIRECTION TO HIGHFLATS TAXI RANK. INBOUND ROUTE SAME AS ROUTE 1 UP TO M4 THEN: LEFT INTO SMITH STREET OR LEFT INTO MOORE ROAD, RIGHT INTO WARWICK AVENUE, LEFT INTO ETNA LANE AND PROCEED TO ETNA ROAD TAXI RANK, AND RETURN SUBSTANTIALLY ALONG THE SAME ROUTES TO HIGHFLATS. 				
12.2	FROM HIGH FLATS TAXI RANK, F TO PORT SHEPSTONE ROAD TA PIETERMARITZBURG, ENTERING LEFT INTO COMMERCIAL ROAD, RANK AND RETURN ALONG LON LOOP STREET, LEFT INTO COMMIN THE OPPOSITE DIRECTION.	RIGHT INTO AND ALONG XI RANK IN RICHMOND A 9 PIETERMARITZBURG AI RIGHT INTO LONGMARK IGMARKET STREET, RIGH	R612, TURN RIGHT INTO R56 AND PROCEE AND RETURN TO R56 AND PROCEED TO LONG RICHMOND ROAD, ALEXANDRA ROA KET STREET, LEFT INTO OLD MARKET TAXI HT INTO BOSCHOFF STREET, RIGHT INTO FURN TO HIGHFLATS ALONG THE SAME RO	D,	
12.3	FROM HIGHFLATS TAXI RANK IN		PO, LEFT INTO MAIN STREET TO THE IXOPO S TAXI RANK ALONG THE SAME ROUTE.	C	
12.4			ID ALONG P73 TO HLOKOZI TAXI RANK AND		

		transport Department: Transport Province of KwaZulu-Natal		GAZETTE LGKZNG19-2018- AUG REGION: ALL	
1) 3)	Applicant: T ID NO. 72081	55591086 UMHLANGA ROCKS DURBAN NORTH	2) 4)	Gazette Number: LGKZNG19-2018-AUG Applicant Address: C 17 INANDA INANDA DURBAN KWA-ZULU NATAL 4310	
5)	Existing Lice ID NO. NOT	ence Holder: NOT APPLICABLE APPLICABLE	6)	Existing Licence Holder Address: NOT APPLICABLE	
7)	Type of appl	ication: NEW OPERATING LICENCE	8)	Operating Licence Number: LKNKZN0149095	
9) 11)	Vehicle Type Region: GRF		10)	1 X 15 (SEATED) + 0 (STANDING)	
12.1					
12.2	FROM AN APPROVED TAXI RANK ON BLACKBURN ROAD (RED HILL) ALONG BLACKBURN ROAD, INTO NORTHWAY, LEFT INTO BEACHWAY, LEFT INTO KENSINGTON DRIVE, INTO NEWPORT AVENUE, RIGHT INTO AUBREY DRIVE, LEFT INTO DAVID AVENUE, LEFT INTO BREAMER AVENUE, RIGHT INTO ARMSTRONG AVENUE, AND PROCEED TO LA-LUCIA RANK, OPPOSITE LA-LUCIA MALL FROM LA-LUCIA TAXI RANK INTO ARMSTRONG AVENUE RIGHT IN WILLIAM CAMPBELL DRIVE, LEFT INTO ADDISON DRIVE LEFT INTO UMHLANGA ROCKS DRIVE, LEFT INTO NORTHWAY, INTO N.M.R AVENUE ,INTO WALNUT ROAD, RIGHT INTO MANSFIELD ROAD, RIGHT INTO MARKET ROAD AND PROCEED TO RANK ON MARKET ROAD, RETURN ROUTE SAME AS 1.				
12.3	3. FROM AN APPROVED TAXI RANK IN TANAGER WAY (UMHLANGA) TO DURBAN. INTO TANAGER RIGHT INTO LAGOON DRIVE, RIGHT INTO LIGHTHOUSE ROAD RIGHT INTO UMHLANGA ROCKS DRIVE, LEFT INTO ADDISON DRIVE, PROCEED TO LA-LUCIA TAXI RANK, FROM LA LUCIA TAXI RANK INTO ARMSTRONG AVENUE, LEFT INTO WILLIAM CAMPBELL DRIVE, INTO NEWPORT AVENUE, INTO KENSINGTON DRIVE, RIGHT INTO BEACH WAY, LEFT INTO NORTHWAY, INTO N.M.R AVENUE, INTO WALNUT ROAD, RIGHT INTO ORDINANCE ROAD, INTO LEOPOLD STREET, RIGHT INTO WARWICK AVENUE, INTO MARKET ROAD AND PROCEED TO THE RANK ON CENTENARY ROAD AND RETURN ALONG THE SAME ROUTE.				
12.4	4. FROM AN APPROVED TAXI RANK IN UMHLANGA TO AN APPROVED TAXI RANK IN DURBAN. INTO TANAGER WAY, RIGHT INTO LAGOON DRIVE, RIGHT INTO LIGHTHOUSE ROAD, RIGHT INTO UMHLANGA ROCKS DRIVE, LEFT INTO ADDISON DRIVE, LEFT INTO WILLIAM CAMPBELL DRIVE, RIGHT INTO ARMSTRONG AVENUE AND PROCEED TO LA LUCIA TAXI RANK , BACK INTO ARMSTRONG AVENUE AND PROCEED TO LA LUCIA TAXI RANK, BACK INTO ARMSTRONG AVENUE , LEFT INTO BREAMAR AVENUE , RIGHT INTO DAVID AVENUE, RIGHT INTO AUBREY DRIVE, LEFT INTO NEWPORT AVENUE , INTO KENSINGTON DRIVE, RIGHT INTO BEACHWAY , RIGHT INTO NORTHWAY , INTO BLACKBURN ROAD, AND LEFT INTO NORTHCOAST ROAD INTO UMGENI ROAD, RIGHT INTO LEOPOLD STREET , RIGHT INTO WARWICK AVENUE AND PROCEED TO THE RANK IN CENTENARY ROAD.				
12.5	5. FROM AN APPROVED TAXI RANK IN UMHLANGA ROCKS. FROM: TANAGER WAY TO AN APPROVED TAXI RANK IN DURBAN INTO DURBAN, INTO TANAGER WAY, LEFT INTO LAGOON DRIVE4, LEFT INTO NEWLANDS DRIVE, RIGHT INTO PARK DRIVE, LEFT INTO PROTLAND DRIVE, INTO HERALD, LEFT INTO CAMPBELL DRIVE, RIGHT INTO HERRWOOD DRIVE, INTO UMHLANGA ROCKS DRIVE, RIGHT INTO NORTHWAY, INTO BLACK BURN ROAD, LEFT INTO NORTH COAST ROAD, INTO UMGENI ROAD, RIGHT INTO LEOPOLD STREET, RIGHT INTO WARWICK AVENUE, INTO CENTENARY ROAD, TURN RIGHT AND PROCEED TO THE RANK ON CENTENARY ROAD. RETURN ROUTE.				



transport

Transport Province of KwaZulu-Natal GAZETTE LGKZNG19-2018-AUG

REGION: ALL

12.6 6. FROM AN APPROVED TAXI RANK IN UMHALNGA ROCKS.

FROM TANAGER WAY TO AN APPROVED TAXI RANK IN DURBAN, INTO TANAGER WAY, RIGHT INTO LAGOON DRIVE, RIGHT INTO LIGHTHOUSE ROADS, LEFT INTO THE M4, ALONG THE M4, ALONG THE M4, INTO STANGER STREET, RIGHT INTO ORDANANCE ROAD, INTO LEOPOLD STEET, RIGHT INTO WARWICK AVENUE, INTO CENTENARY ROAD, TURN RIGHT AND PROCEED TO THE RANK ON CENTENARY ROAD. RETURN ROUTE.

	transport Department: Transport Province of KwaZulu-Natal		GAZETTE LGKZNG19-2018- AUG REGION: ALL		
1)	Application Number: APP0095658	2)	Gazette Number: LGKZNG19-2018-AUG		
3)	Applicant: S KHUBONE ID NO. 4704060736082 Association: HIGHFLATS TAXI ASSOCIATION	4)	Applicant Address: P O BOX 282 HIGHFLATS 3306		
5)	Existing Licence Holder: NOT APPLICABLE ID NO. NOT APPLICABLE	6)	Existing Licence Holder Address: NOT APPLICABLE		
7)	Type of application: NEW OPERATING LICENCE	8)	Operating Licence Number: NOTAVAILABLE		
9)	Vehicle Type: MINIBUS	10)	1 X 15 (SEATED) + 0 (STANDING)		
11)	Region: SISONKE				
12.1	HIGHFLATS TO DURBAN FROM HIGHFLATS TAXI RANK, TURN LEFT INTO R612 AND PROCEED TO PARK RYNIE, LEFT INTO N2 AND PROCEED TO DURBAN, ENTERING DURBAN ALONG THE (M4) SOUTHERN FREEWAY, TURN LEFT INTO MOORE ROAD AND PROCEED TO RANK 100A IN SYDNEY ROAD AND RETURN TO HIGHFLATS TAXI RANK AS FOLLOWS: FROM SYDNEY ROAD TAXI RANK, RIGHT INTO CANBERRA ROAD OR MC DONALD ROAD, RIGHT INTO GALE STREET AND PROCEED AS PER ROUTE 1 IN THE OPPOSITE DIRECTION TO HIGHFLATS TAXI RANK. INBOUND ROUTE SAME AS ROUTE 1 UP TO M4 THEN: LEFT INTO SMITH STREET OR LEFT INTO MOORE ROAD, RIGHT INTO WARWICK AVENUE, LEFT INTO ETNA LANE AND PROCEED TO ETNA ROAD TAXI RANK, AND				
	RETURN SUBSTANTIALLY ALONG THE SAME RO				
12.2	HIGHFLATS TO PIETERMARITZBURG FROM HIGH FLATS TAXI RANK, RIGHT INTO AND ALONG R612, TURN RIGHT INTO R56 AND PROCEED TO PORT SHEPSTONE ROAD TAXI RANK IN RICHMOND AND RETURN TO R56 AND PROCEED TO PIETERMARITZBURG, ENTERING PIETERMARITZBURG ALONG RICHMOND ROAD, ALEXANDRA ROAD, LEFT INTO COMMERCIAL ROAD, RIGHT INTO LONGMARKET STREET, LEFT INTO OLD MARKET TAXI RANK AND RETURN ALONG LONGMARKET STREET, RIGHT INTO BOSCHOFF STREET, RIGHT INTO LOOP STREET, LEFT INTO COMMERCIAL ROAD AND RETURN TO HIGHFLATS ALONG THE SAME ROUTE IN THE OPPOSITE DIRECTION.				
12.3	B HIGHFLATS TO UMZINTO				
	FROM HIGHFLATS TAXI RANK, TURNS LEFT INT RETURN ALONG THE SAME ROUTE.	O R612 AI	ND PROCEED TO UMZINTO TAXI RANK AND		
12.4	HIGHFLATS TO ST FAITHS.				
	FROM HIGHFLATS TAXI RANK TO ST FAITHS TA		ALONG P68 AND RETURN.		
12.5	5 HIGHFLATS TO IXOPO FROM HIGHFLATS TAXI RANK INTO ALONG R61 TAXI RANK IN MAIN STREET AND RETURN TO H				

		transport Department: Transport Province of KwaZulu-Natal		GAZETTE LGKZNG19-2018- AUG REGION: ALL		
1)	Application N	Number: APP0098930	2)	Gazette Number: LGKZNG19-2018-AUG		
3)	Applicant: A ID NO. 78103 Association:		4)	Applicant Address: 174 RD CHATSWORTH DURBAN KWA-ZULU NATAL 4092		
5)	Existing Lice ID NO. NOT A	e nce Holder: NOT APPLICABLE APPLICABLE	6)	Existing Licence Holder Address: NOT APPLICABLE		
7)		ication: NEW OPERATING LICENCE	8)	Operating Licence Number: LGKZN1203000056		
9)	Vehicle Type		10)	1 X 15 (SEATED) + 0 (STANDING)		
11) 12.1	Region: NIN			RE IN JOYHURST STREET TO SHALLCROSS		
12.1	RIDGE CE CHATSWO ROAD 702 ARENA P, MOORCR SHALLCR	ENTRE IN LINK ROAD, TURN RIGHT INTO J ORTH CIRCLE, LEFT INTO CROFTDENE DF 2, LEFT INTO ROAD 701, RIGHT INTO ROAI	IOYHU RIVE, F D 751, IVE, RI OAD, F	RST STREET, TURN RIGHT INTO RIGHT INTO MONTDENE DRIVE, LEFT INTO RIGHT INTO MOORTON DRIVE, LEFT INTO GHT INTO CROSSMOOR DRIVE, LEFT INTO RIGHT INTO LINK ROAD, UP UNTIL		
12.2	CHECKER	RS CENTRE IN JOYHURST STREET IN CHA	ATSWC	ORTH, TO DURBAN:		
	FROM CHECKERS CENTRE IN JOYHURST STREET, CHATSWORTH, TO BONDAW. FROM CHECKERS CENTRE IN JOYHURST STREET, CHATSWORTH, RIGHT INTO MAIN STREET, LEFT INTO CHATSDENE STREET, RIGHT INTO FLORENCE NIGHTINGALE DRIVE, LEFT INTO HIGGINSON HIGHWAY, RIGHT INTO CROSSMOOR DRIVE, LEFT INTO MOORCROSS DRIVE, LEFT INTO ROAD 1124 UP UNTIL THE CORNER WITH KLAARWATER DRIVE, AND RETURN ALONG ROAD 1124, LEFT INTO MOORCROSS DRIVE, INTO ARENA PARK DRIVE, RIGHT INTO MOORTON DRIVE, LEFT INTO ROAD 751, LEFT INTO ROAD 701, RIGHT INTO 702, RIGHT INTO ROAD 502, LEFT INTO ROAD 501, RIGHT INTO ARENA PARK DRIVE, LEFT INTO CHATSWORTH CIRCLE, RIGHT INTO MAIN STREET, INTO ROAD 301, RIGHT INTO WOODHURST DRIVE, INTO COLLIER AVENUE, RIGHT INTO CHATSWORTH MAIN ROAD, INTO PELICAN DRIVE, LEFT INTO HAVENSIDE DRIVE, RIGHT INTO IMPALA DRIVE, RIGHT INTO HIGGINSON HIGHWAY, INTO GRIMBYS ROAD, LEFT INTO SOUTH COAST ROAD, RIGHT INTO SOUTHERN FREEWAY, LEFT INTO MOORE ROAD, RIGHT INTO WARWICK AVENUE, RIGHT INTO ALICE STREET, RIGHT INTO SOLDIERS WAY, RIGHT INTO PINE STREET RANK NO. 84 OR ALTERNATIVELY INTO ALBERT STREET, THEN LEFT INTO PRINCE EDWARD STREET INTO RANK 116 AND RETURN ALONG PRINCE ALFRED, INTO SMITH STREET, INTO SOUTHERN FREEWAY AND RETURN ALONG THE FORWARD ROUTE IN REVERSE.					
12.3	FROM PRIVATE RANKING FACILITIES: CHECKERS CENTRE IN JOYHURST STREET TO LOTUS GARAGE IN CHATSWORTH MAIN ROAD. RIGHT BHAKTIVEDANTA SWAMI CIRCLE, RIGHT INTO MAIN STREET, DIRECT INTO FLORENCE NIGHTINGALE DRIVE, LEFT INTO SUNSET AVENUE, LEFT INTO ERICA AVENUE, RIGHT INTO SYRINGA AVENUE, LEFT INTO WOOHURST DRIVE, RIGHT INTO COLLIER AVENUE, LEFT INTO CHATSWORTH MAIN ROAD, AND PROCEED TO LOTUS GARAGE AND RETURN ALONG THE FORWARD ROUTE IN REVERSE TO CHECKERS CENTRE IN JOYHURST STREET.					
12.4	SHOPPIN RIGHT IN RIGHT IN INTO SUN INTO SILV	G MALL. TO JOYHURST STREET, RIGHT INTO CHA ⁻ TO SILVERGLEN DRIVE, DIRECT INTO BUL /MERFIELD ROAD, LEFT INTO PELICAN DI	TSWOI LL-BUL RIVE, L	RE IN JOYHURST STREET TO SILVERGLEN RTH CIRCLE, LEFT INTO CROFTDENE DRIVE, L DRIVE, LEFT INTO HAVENSIDE DRIVE, LEFT .EFT INTO SILVERGLEN DRIVE, AND PROCEED & THE FORWARD ROUTE IN REVERSE TO		

		transport Department: Transport Province of KwaZulu-Natal	GAZETTE LGKZNG19-2018- AUG REGION: ALL
12.5	FROM CH	IECKERS CENTRE IN JOYHURST STREET IN CHATSWORTH, TO DURI	BAN:
	INTO CHA HIGHWAY UNTIL TH MOORCR LEFT INTO ARENA PA RIGHT INTO PEL HIGGINSO FREEWAY RIGHT INTO STREET, ALFRED, ROUTE INTO	IECKERS CENTRE IN JOYHURST STREET, CHATSWORTH, RIGHT INT ATSDENE STREET, RIGHT INTO FLORENCE NIGHTINGALE DRIVE, LEF Y, RIGHT INTO CROSSMOOR DRIVE, LEFT INTO MOORCROSS DRIVE, E CORNER WITH KLAARWATER DRIVE, AND RETURN ALONG ROAD OSS DRIVE, INTO ARENA PARK DRIVE, RIGHT INTO MOORTON DRIVI O ROAD 701, RIGHT INTO 702, RIGHT INTO ROAD 502, LEFT INTO ROA ARK DRIVE, LEFT INTO CHATSWORTH CIRCLE, RIGHT INTO MAIN STI TO WOODHURST DRIVE, INTO COLLIER AVENUE, RIGHT INTO MAIN STI ICAN DRIVE, LEFT INTO HAVENSIDE DRIVE, RIGHT INTO IMPALA DRI ON HIGHWAY, INTO GRIMBYS ROAD, LEFT INTO SOUTH COAST ROAD Y, LEFT INTO MOORE ROAD, RIGHT INTO WARWICK AVENUE, RIGHT TO SOLDIERS WAY, RIGHT INTO PINE STREET RANK NO. 84 OR ALTE THEN LEFT INTO PRINCE EDWARD STREET INTO RANK 116 AND RET INTO SMITH STREET, INTO SOUTHERN FREEWAY AND RETURN ALO I REVERSE.	T INTO HIGGINSON LEFT INTO ROAD 1124 UP 1124, LEFT INTO E, LEFT INTO ROAD 751, AD 501, RIGHT INTO REET, INTO ROAD 301, SWORTH MAIN ROAD, VE, RIGHT INTO D, RIGHT INTO SOUTHERN INTO ALICE STREET, ERNATIVELY INTO ALBERT FURN ALONG PRINCE NG THE FORWARD
12.6	CENTRE MONTDEI MOORTO CROSSMO LINK ROA	NK NO. 80 AT R. K. KHANS HOSPITAL IN CHATSWORTH CIRCLE TO C IN LINK ROAD, LEFT INTO CHATSWORTH CIRCLE, LEFT INTO CROFTI NE DRIVE, LEFT INTO ROAD 702, LEFT INTO ROAD 701, RIGHT INTO F N DRIVE, LEFT INTO ARENA PARK DRIVE, DIRECT INTO MOORCROS OOR DRIVE, LEFT INTO MOORCROSS DRIVE, RIGHT INTO KLAARWAT D, PROCEED TO CHATSWORTH RIDGE CENTRE AND RETURN ALON RSE TO R. K. KHANS HOSPITAL IN CHATSWORTH CIRCLE.	DENE DRIVE, RIGHT INTO ROAD 751, RIGHT INTO S DRIVE, RIGHT INTO TER ROAD, RIGHT INTO
12.7	MONTFO	RD TO MONTFORD	
	RIGHT IN SEVEN TA	NK NO. 113 AT MONTFORD SHOPPING COMPLEX TO SEVEN TANKS, TO ROAD 702, RIGHT INTO ROAD 704, RIGHT INTO NATURE RESERVI ANKS AND RETURN ALONG THE FORWARD ROUTE IN REVERSE TO F RD SHOPPING COMPLEX.	E ROAD, PROCEED TO
12.8	SHOPPIN NIGHTING HAVENSI	RANK NO 80 AT R. K. KHANS HOSPITAL IN CHATSWORTH CIRCLE TO G CENTRE IN IMPALA DRIVE, RIGHT INTO CHATSWORTH CIRCLE, RIG GALE DRIVE, RIGHT INTO WESTCLIFF DRIVE, DIRECT INTO PELICAN I DE DRIVE, RIGHT INTO IMPALA DRIVE, INTO MOBENI HEIGHTS SHOP ALONG THE FORWARD ROUTE IN REVERSE TO R. K. KHAN HOSPITA	GHT INTO FLORENCE DRIVE, RIGHT INTO PING CENTRE AND

	transport Department: Transport Province of KwaZulu-Natal		GAZETTE LGKZNG19-2018- AUG REGION: ALL					
1)	Application Number: APP0099700	2)	Gazette Number: LGKZNG19-2018-AUG					
3)	Applicant: DL HLABISA ID NO. 6108105812080 Association: INSELENI TAXI ASSOCIATION	4)	Applicant Address: P O BOX 81179 EMPANGENI 3880					
5)	Existing Licence Holder: NOT APPLICABLE ID NO. NOT APPLICABLE	6)	Existing Licence Holder Address: NOT APPLICABLE					
7)	Type of application: NEW OPERATING LICENCE	8)	Operating Licence Number: LKNKZN0120586					
9)	Vehicle Type: MINIBUS	10)	1 X 15 (SEATED) + 0 (STANDING)					
11)	Region: UTHUNGULU							
12.1	APPROVED ROUTES NSELENI TAXI ASSOCIATION							
	NSELENI TO RICHARDS BAY:							
	ROUTE 1:							
	FROM NSELENI TAXI RANK INTO N2, INTO R34 A BRACKEHAM ROAD, INTO ALTON ROAD, INTO B RICHARDS BAY TAXI RANK AND RETURN.							
12.2	NSELENI TO MTUBATUBA: NSELENI TAXI RANK TURN LEFT INTO N2, PROC							
12.3	ROUTE 3: NSELENI TO MKHUZE: NSELENI INTO N2, PROCEED ALONG N2, TURN I	_EFT INTO) MKHUZE TAXI RANK AND RETURN.					
12.4	ROUTE 4: NSELENI TO EMPANGENI: NSELENI TAXI RANK TO EMPANGENI TURN RIGHT JOINING N2 SOUTH DRIVING TO EMPANGENI RAIL, TURN RIGHT LEAVING N2 TO R34 ROAD TO EMPANGENI RAIL, TURN LEFT TO MAIN ROAD THEN TURN RIGHT BY USING TANNER ROAD, LEAVE TANNER ROAD STRAIGHT TO THE TAXI RANK AT EMPANGENI RAIL, THEN DRIVE TO EMPANGENI UP TOWN BY USING TANNER ROAD, TURN LEFT JOINING MAXWELL STREET, TURN LEFT TO EMPANGENI TAXI RANK AND RETURN.							
12.5	ROUTE 5: NSELENI TO MKHOMA: FROM NSELENI TAXI RANK INTO BHEJANE ROAD, PROCEED ALONG BHEJANE, PASS MKHOMA (PICK UP PASSENGERS), MKHOMA TAXI RANK AND RETURN.							
12.6	NSELENI TO MABHUYENI FROM NSELENI TAXI RANK USING BHEJANE RO							
12.7	ROUTE 7: NSELENI TO KWANGWANASE: FROM NESLENI INTO N2, PROCEED ALONGN2 P INTO KWANGWANASE TAXI RANK AND RETURN		UZE & TURN LEFT INTO PS22/1 AND PROCEED					

		transport			GAZETTE	
2		Transport			LGKZNG19-2018- AUG	
	INTERNAL STATE	Province of KwaZulu-Natal			REGION: ALL	
1)	Application	Number: APP0100398	2)	Gazette Number: LG	KZNG19-2018-AUG	
3)	Applicant: M ID NO. 5505 Association OWNERS AS	190638083 : BHAMSHELA-APPELSBOSCH TAXI	4)	Applicant Address: 33 JUDITH CRESCEN NORTHDALE 3201	NT	
5)	Existing Licence Holder: SA THUSI ID NO. 5509065686086		6)	Existing Licence Holder Address: P O BOX 90003 OZWATHINI OZWATHINI KWA-ZULU NATAL 3242		
7)	Type of app	lication: DECEASED TRANSFER	8)	Operating Licence N	umber: LKNKZN0111084	
9)	Vehicle Type	e: NOT AVAILABLE	10)	1 X 15 (SEATED) + 0	(STANDING)	
11) 12.1		GUNGUNDLOVU	0			
	 BHAMSHELA - PIETERMARITZBURG INBOUND (FORWARD) FROM (ORIGIN):BHAMSHELA (KPX0074) TO: (DESTINATION): PIETERMARITZ STREET RANK NO.2-PATON TO GINMAN (KPC0047) ROUTE: D1620,MR25,P424,MR6,Bhambatha(Greytown),Church,Masukwana (East),Pietermaritz OUTBOUND (RETURN) FROM (ORIGIN): PIETERMARITZ STREET RANK NO.2-PATON TO GINMAN (KPC0047) TO (DESTINATION): BHAMSHELA (KPX0074) ROUTE: Pietermaritz,Retief,Church,Bhambatha (Greytown),MR6,P424,MR25,D1620 					
12.2	 ROUTE 2. BHAMSHELA - WARTBURG INBOUND FROM (ORIGIN): BHAMSHELA (KPX0074) TO (DESTINATION): WARTBURG RANK NO.2-OFF ROAD TO MR25 (KPX0053) ROUTE: D1620,MR25 OUTBOUND FROM (ORIGIN): WARTBURG RANK NO.2-OFF ROAD TO MR25 (KPX0053) TO (DESTINATION): BHAMSHELA (KPX0074) ROUTE: MR25,D1620 					
12.3	BHAMSH INBOUNE FROM (O TO(DEST ROUTE:E OUTBOU FROM (O	ELA - DALTON) RIGIN): BHAMSHELA (KPX0074) INATION): DALTON RANK NO.2 (KPX0052) 01620,MR25,P63,P156,P342				

	Department:	GAZETTE LGKZNG19-2018- AUG REGION: ALL
12.4	ROUTE 4. BHAMSHELA - GREYTOWN INBOUND FROM (ORIGIN): BHAMSHELA (KPX0074) TO (DESTINATION): GREYTOWN ROUTE: D1620,MR25,P63,P156,P342,P156,P342,P159,(MR6) OUTBOUND FROM (ORIGIN): Greytown TO (DESTINATION): Bhamshela ROUTE:(MR6),P159,P342,P156,P63,MR25,D1620	
12.5	ROUTE 5. BHAMSHELA - TONGAAT INBOUND FROM (ORIGIN): BHAMSHELA (KPX0074) TO (DESTINATION): TONGAAT ROUTE: D1620,MR25,(P2-2) OUTBOUND FROM (ORIGIN): TONGAAT TO (DESTINATION): BHAMSHELA (KPX0074) ROUTE: (P2-2),MR25,D1620	
12.6	ROUTE 6. BHAMSHELA - JOHANNESBURG (via MooiRiver) INBOUND: FROM (ORIGIN): BHAMSHELA (KPX0074) TO (DESTINATON): JOHANNESBURG ROUTE: D1620,MR6,BHAMBATHA (GREYTOWN),N3 OUTBOUND: FROM (ORIGIN): JOHANNESBURG TO (DESTINATION): BHAMSHELA (KPX0074) ROUTE: N3,bHAMBATHA(GREYTOWN),MR6,P424,MR25,D1620 ALTERNATE ROUTINGS NONE RESTRICTIONS NONE SPECIAL CONDITIONS NONE DISPUTES AGAINTS BHAMSHELA -APPELBOSBOSH TAXI OWNERS ASSOCIATION NONE	Ν
12.7	ROUTE 00 CHARTER SERVICE FROM BHAMSHELA-APPELSBOSH TAXI RANK TO POINT WITHIN THE PROVINCE PICKING UP OR SETTING DOWN OF PASSENGERS EN ROUTE.	OF KZN ONLY. NO

		transport Department: Transport Province of KwaZulu-Natal	GAZETTE LGKZNG19-2018- AUG REGION: ALL
12.8	INBOUND FROM (OI TO (DEST ROUTE: D OUTBOUI FROM (OI TO (DEST ROUTE: (I ALTERNA NONE RESTRIC NONE SPECIAL NONE	RIGIN): BHAMSHELA (KPX0074) TINATION): DURBAN D1620,MR25,(P2-2,P426,N2) ND RIGIN): DURBAN TINATION): BHAMSHELA (KPX0074) N2,P426,P2-2),MR25,D1620 TE ROUTINGS	

		transport Department: Transport Province of KwaZulu-Natal		L	GAZETTE GKZNG19-2018- UG REGION: ALL		
1)	Application	Number: APP0100705	2)	Gazette Number: LGKZ	ZNG19-2018-AUG		
3)	Applicant: M ID NO. 9003 Association		4)	Applicant Address: PO BOX190 THORNVILLE 3760			
5)	 5) Existing Licence Holder: RB NXELE 6) Existing Licence Holder Addres PO BOX 190 THORNVILLE KWAZULU NATAL 				er Address:		
				3760			
7)	Type of appl	lication: DECEASED TRANSFER	8)	Operating Licence Number: LGKZN0403001466			
9)	Vehicle Type	e: MINIBUS	10)	1 X 15 (SEATED) + 0 (S	STANDING)		
11)	Region: UM	GUNGUNDLOVU					
12.1	VIA P117	ELL TO DURBAN INBOUND (OUTBOUND) FR , P338, N3 (P400, MR1-1, N3) TO (DESTINAT : DURBAN VIA N3, P338, P117 TO (DESTINA	10N): I	DURBÁN OUTBOUND (R	RETURN) FROM		
12.2	2 HOPEWE	ELL TO MATATIELE.					
	SHEPSTO	D FROM: HOPEWELL TAXI RANK P117 (KPX) DNE, RETURN SHEPSTONE, MR5, (N2) TO N	ΛΑΤΆΤ	IELE.			
		JND FROM: MATATIELE VIA (N2), MR5, SHE 38, P117 TO (DESTINATION): HOPEWELL TA			NE, CHILLEY, DURBAN,		
12.3	B HOPEWE	LL TO PIETERMARITZBURG.					
		INBOUND FROM: HOPEWELL TAXI RANK P117(KPX0001) VIA P117, P338, MR5, RICHMOND, ALEXANDRA, COLLEGE, WEST, BERG TO BERG STREET RANK NO.4-JAMES TO EAST(KPC0027).					
	PIETERM	OUTBOUND FROM: BERG STREET RANK NO.4-JAMES TO EAST (KPC0027) VIA BERG, EAST, PIETERMARITZ, WEST, COLLEGE, ALEXANDRA, RICHMOND, MR5,P338, P117 TO HOPEWELL TAXI RANK P117 (KPX001).					
		ONS: NO PICKING UP OR SETTING DOWN (DRWARD AND RETURN TRIPS.	OF PA	SSENGERS BETWEEN E	EAST AND FOXHILL ON		

			transport Department: Transport Province of KwaZulu-Natal			GAZETTE LGKZNG19-2018- AUG REGION: ALL		
1)	Ар	plication N	Number: APP0100716	2)	Gazette Number: LG	KZNG19-2018-AUG		
3)	ĪD	plicant: M NO. 90031 sociation:		4)	Applicant Address: PO BOX 190 THORNVILLE 3760			
5)	ID NO. 5204195636082 PO BO THORN				Existing Licence Hol PO BOX 190 THORNVILLE KWAZULU NATAL	RNVILLE		
					3760			
7)	Ту	pe of appli	ication: DECEASED TRANSFER	8)	Operating Licence Number: LGKZN0403001467			
9)	Ve	hicle Type	: MINIBUS	10)	1 X 15 (SEATED) + 0 (STANDING)			
11)	Re	gion: UMO	GUNGUNDLOVU					
12.1		VIA P117,	LL TO DURBAN INBOUND (OUTBOUND) FR P338, N3 (P400, MR1-1, N3) TO (DESTINAT DURBAN VIA N3, P338, P117 TO (DESTINA	ION): I	DURBÁN OUTBOUND	(RETURN) FROM		
12.2	2	HOPEWE	ELL TO MATATIELE.					
			FROM: HOPEWELL TAXI RANK P117 (KPX0 DNE, RETURN SHEPSTONE, MR5, (N2) TO M			DURBAN, CHILLEY,		
			ND FROM: MATATIELE VIA (N2), MR5, SHEF 8, P117 TO (DESTINATION): HOPEWELL TA			ONE, CHILLEY, DURBAN,		
12.3	;	HOPEWE	LL TO PIETERMARITZBURG.					
		INBOUND FROM: HOPEWELL TAXI RANK P117(KPX0001) VIA P117, P338, MR5, RICHMOND, ALEXANDRA, COLLEGE, WEST, BERG TO BERG STREET RANK NO.4-JAMES TO EAST(KPC0027).						
			ND FROM: BERG STREET RANK NO.4-JAME ARITZ, WEST, COLLEGE, ALEXANDRA, RIC K001).					
			ONS: NO PICKING UP OR SETTING DOWN C RWARD AND RETURN TRIPS.	of Pa	SSENGERS BETWEEN	EAST AND FOXHILL ON		

			transport				GAZETTE	
2	2		Department: Transport				LGKZNG19-2018- AUG	
	AAS BURG	E SUR	Province of KwaZulu-	Natal			REGION: ALL	
1)	Ар	plication N	umber: APP0101000		2)	Gazette Number: LG	KZNG19-2018-AUG	
3)	Applicant: J MCHUNU ID NO. 6308070764080 Association: KWANDENGEZI TAXI OWNERS ASSOCIATION				4)	Applicant Address: A6062 KWANDENGE PINETOWN KWAZULU NATAL 3600	ZI	
5)	Existing Licence Holder: NOT APPLICABLE ID NO. NOT APPLICABLE				6)	Existing Licence Holder Address: NOT APPLICABLE		
7)	Ту	pe of appli	cation: NEW OPERATI	NG LICENCE	8)	Operating Licence N	lumber: 1256690	
9)	Ve	hicle Type	: MINIBUS		10)	1 X 12 (SEATED) + 0	(STANDING)	
11)	Re	gion: DUR	BAN WEST					
12.1	.1 FROM KWANDENGEZI TAXI RANK IN TOM-TOM ROAD, RIGHT INTO AND ALONG OLD MAIN ROAD, INTO THE M1 WHICH BEBOMCES HIGGINSON HIGHWAY IN AN EASTERLY DIRECTION AND PROCEED INTO GRIMSBY ROAD, INTO SOUTH COAST ROAD, INTO M7, INTO UMBILO ROAD, INTO WARWICK AVENUE, INTO ALICE STREET, LEFT INTO LEOPOLD STREET AND PROCEED TO CANNONGATE TAXI RANK, AND RETURN TO KWANDE-NGEZI TAXI RANK GENERALLY ALONG THE SAME ROOUTE IN THE OPPOSITE DIRECTION. 2.2 FROM KWANDENGEZI TAXI RANK IN TOM-TOM ROAD, RIGHT INTO AND ALONG OLD RICHMOND							
	ROAD (MR518 WHICH BECOMES MR468), TURN LEFT INTO M1, PROCEED INTO AND ALONG RICHM ROAD TO THE ON-RAMP TO THE N3, TURN RIGHT ONTO THE N3 AND PROCEED ALONG THE WEST FREEWAY (EAST) INTO OLD DUTCH ROAD, INTO ALICE STREET, INTO SOLDIERS' WAY, RIGHT INTO QUEEN STREET, INTO PINE STREET, INTO RUSSEL STREET, LEFT INTO LEOPOLD STREET AND PROCEED TO CANNONGATE TAXI RANK, AND RETURN TO KWANDE-NGEZI TAXI RANK GENERALL' ALONG THE SAME ROUTE IN THE OPPOSITE DIRECTION.						D ALONG THE WESTERN RS' WAY, RIGHT INTO DLD STREET AND	
12.2	2 FROM KWANDENGEZI TAXI RANK IN TOM-TOM ROAD, RIGHT INTO AND ALONG OLD RICHMOND ROAD (MR518 WHICH BECOMES MR468), TURN LEFT INTO THE M1, PROCEED INTO AND ALONG RICHMOND ROAD, INTO WESTMEAD AND BACK INTO RICHMOND ROAD, INTO AND ALONG OLD MAIN ROAD, TURN RIGHT INTO ANDERSON STREET TAXI RANK IN PINETOWN, AND RETURN TO KWANDENGEZI TAXI RANK AND RETURN USING THE SAME ROUTE.							
		RIGHT IN RICHMON ROAD (M3 CROMPTO	TO AND ALONG OLD R ID ROAD, INTO AND AL 32), INTO ESTON ROAE	ichmond Road, ⁻ Ong old Main R And Proceed T Dad, glenugie R	TURN LE OAD, IN ⁻ O ANDE OAD, OL	EFT INTO THE M1, PR TO CROMPTON STRE RSON STREET TAXI D MAIN ROAD INTO A	RANK IN TOM-TOM ROAD OCEED INTO AND ALONG ET, INTO SHEPSTONE RANK ALONG NDERSON STREET AND	

			transport Department: Transport Province of KwaZulu-Natal			GAZETTE LGKZNG19-2018- AUG REGION: ALL		
1)	Ар	plication N	lumber: APP0101015	2)	Gazette Number: LG	KZNG19-2018-AUG		
3)	ID As:	NO. 81112	INANDA-CROSSROADS TAXI	4)	Applicant Address: 99 GAUVARIDGE CLO NEWLANDS WEST 4037	OSE		
5)		Existing Licence Holder: TB DLAMINI ID NO. 7208125686081		6)	Existing Licence Holder Address: 123 LINNET ROAD WOODHAVEN PARK MONTCLAIR KWAZULU NATAL 4006			
7)	Ту	be of appli	cation: NORMAL TRANSFER	8)	Operating Licence Number: LGKZN1403000117			
9)	Vel	hicle Type	: MINIBUS	10)	1 X 13 (SEATED) + 0	(STANDING)		
11)	Re	gion: GRE	ATER NORTH					
12.1		1. FROM TAXI RAN	EMTSHEBENI TAXI, RIGHT ALONG M25, R K.	IGHT I	MALANDELA ROAD RI	GHT TO CROSSROADS		
12.2		INTO MUS	MTSHEBENI TAXI RANK TO KWAMASHU MI SA ROAD, LEFT INTO JABULA ROAD AND P .A ROAD AND NTOKOZO ROAD.					
12.3		DESCRIBI RIGHT MA PASS MAI R102, RIG AROUND MARKET I VERULAM ROAD, RIG R102, RIG	EMTSHEBENI TAXI RANK USING ROUTE TO ED ABOVE TO TONGAAT TAXI RANK PROC ALANDELA ROAD, INTO HANSLET ROAD, R HATMA GHANDI MEMORIAL HOSPITAL LEF HT INANDA ROAD, LEFT IRELAND STREET AT THE RANK AND PROCEED ON IRELAND LANE AND PROCEED TO TONGAAT TAXI R I TAXI RANK PROCEED ALONG NTOKOZO GHT INTO M25 ALONG M25, LEFT INTO R10 HT INANDA ROAD, LEFT TURN IRELAND S THE SAME ROUTE.	EED A IGHT A T R10 , DRC) STRI ANK A ROAD)2, TU	ALONG NTOKOZO ROA ABERDARE DRIVE, RI 2, TURN RIGHT PHOE OP OFF AT VERULAM T EET, RIGHT INANDA, F AND RETURN BACK O N, RIGHT MUSA ROAD, RN RIGHT PHOENIX F	AD, RIGHT MUSA ROAD, GHT PHOENIX HIGHWAY, NIX HIGHWAY, LEFT FAXI RANK, TURN RIGHT R102, LEFT INTO N THE SAME ROUTE TO RIGHT MALANDELA IIGHWAY, LEFT INTO		
12.4		EMEPHIN STRAIGH	TSHEBHENI TAXI RANK ON M25, STRAIGH I DAM AND RETURN BACK ON THE SAME T TO P138 TURNING AT THE INTERSECTIO JRN BACK ON THE SAME ROUTE.	ROUT	E. FROM EMTSHEBHE	ENI TAXI RANK M25,		

			trans Departme Transport Province	nt:	u-Natal					GAZI LGKZNG1 AUG REGION: J	
1)	Appl	ication N	lumber: AF	P0101122			2)	Gazette	Number: LC	GKZNG19-20)18-AUG
3)					4)	Z 532 UN P O UML DURBAN					
5)			nce Holder APPLICABL		PLICABLE		6)		Licence Ho PLICABLE	older Addres	ss:
7)	Туре	of appli	cation: NE	W OPERA	TING LICE	ENCE	8)	Operatir	ig Licence I	Number: LKI	NKZN0114300
1		cle Type on: NING	: MINIBUS				10)	1 X 13 (S	SEATED) + () (STANDING	G)
12.1				2							
12.2	K R D R A R 2.C S B I L I P	WAMNY, OUTE 1: FROM 2 INIZULU IGHT INT ND PRO OUTE 2 FROM HICAGO PINAL R ⁱ HAMBAT ITO MSC EFT INTC ROCEEL	ANDU TAXI Z RANK, JC GROVE, T TO BOYI SI CEED AS F Z RANK, J CRESCEN OAD, TURN THA STREE QHOBOZA (OWNERS	. ROAD, T IT INTO B VENUE, I E 5. H SPINAL RETURN AMBATHA EFT INTC T, TURN L EET, RIGH	URN RIG HUBESI F LEFT INT(RIGHT IN A STREET) JEQE LN LEFT INT(HT INTO J	URN RIG ITO SOU , TURN II , TURN II MNYAN	, TURN RI E ROAD, HT INTO I'H SPINAI VTO SHAK RIGHT INT DU ROAD	GHT INTO I LEFT INTO ROAD TO A CIRCLE (O MAFUKU , TURN RIG	SOUTH SPI CC SECTIO (BB). TURN ZELA STRE	GROVE, TURN NAL ROAD ON, SOUTH RIGHT INTO ET, TURN LEFT ANDI ROAD,
12.3	3. R ℝ D 5.	ETURN / OAD, TU ITO MR6 RIVE, TU	ALONG RO IRN INTO (I 60, RIGHT II	AD 2456, F MR60), UM NTO ROAE	RIGHT INT BUMBUL D 2103 U S	FO ROAD U ROAD 1 SECTION,	2403, RIG O Y SEC TURN LE	GHT INTO TION PHIL EFT INTO I	107159, RIC _ANI AREA / ROAD2108,	AND RETUR RIGHT INTO	2474 AND OUTH SPINAL RN, TURN LEFT O MAYIBUYE AS PER ROUTE
12.4	4. 16 R	603, TUR IGHT IN	N RIGHT II	NTO UMDL 603 INTO I	EBE ROA ROAD 170	AD, RIGHT	INTO BA	NANA RC	AD, LEFT J	RN RIGHT II OIN UMDLE ANGOSUTH	



Department: Transport Province of KwaZulu-Natal



CLOS MAYI DRIVI PASS STRE KING 5.2. M EI M W U I N N N	TE 5 FROM Z RANK, JOIN SOUTH SPINAL ROAD, LEFT INTO ROAD 2631 INTO KING SENZANGAKHONA SE AND RETURN RIGHT INTO SOUTH SPINAL ROAD, TURN RIGHT INTO ROAD 2403, INTO BUYE STREET, TURN LEFT INTO PHAMBILI ROAD, P SECTION, TURN RIGHT INTO MAYIBUYE E, TURN LEFT INTO ROAD 421 AND JOIN MANGOSUTHU HIGHWAY, V ROBOT, PASS EZIMBUZINI, MSHIYENI HOSPITAL, PASS REUNION, JOIN M30, JOIN M4 FREEWAY TO DURBAN INTO WEST SET TO POINT ROAD, TURN LEFT INTO FIELD STREET, TURN LEFT INTO PINE STREET, ALONG SGATE TO MARKET, TO RANK 101/50 AND RETURN ALONG THE SAME ROUTE IN REVERSE. FROM Z RANK JOIN MKHIWANE STREET, LEFT INTO AYIBUYE DRIVE, TURN RIGHT INTO ROAD 1603, INTO PHRAIM MDALA INTO MAPHUMULO ROAD, RIGHT INTO ANGOSUTHU HIGHWAY TO SOUTH COAST ROAD PASS /EMA, MOBENI, CLAIRWOOD, LEFT INTO EDWIN SWALES VC RIVE RIGHT INTO SARNIA ROAD, INTO UMBILO ROAD, RIGHT ITO BEREA ROAD, LEFT INTO WARWICK AVENUE, RIGHT ITO ALICE STREET, RIGHT INTO MARKET ROAD AND ROCEED TO MARKET RANK 101/50, AND RETURN.
5.3.	FROM MANGOSUTHU HIGHWAY, RIGHT INTO ROAD NO. 12 AND PROCEED TURNING LEFT INTO EZIMBUZINI TAXI RANK OR PROCEED JOINING OLD SOUTH COAST ROAD, RIGHT INTO SOUTH COAST ROAD, PROCEED TO JOIN M4 INKOSI ALBERT LUTHULI FREEWAY AND PROCEED TO RANK 101/50.
5.4.	FROM MANGOSUTHU HIGHWAY TURN LEFT INTO OFF RAMP TO MSHIYENI HOSPITAL AND TURNING LEFT INTO AN ON RAMP TO MANGOSUTHU HIGHWAY INTO SOUTH COAST ROAD AND PROCEED TO THE M4 (INKOSI ALBERT LUTHULI FREEWAY).LEFT INTO MOORE ROAD OFF RAMP INTO WARWICK AVENUE, RIGHT INTO ALICE STREET, RIGHT INTO MARKET ROAD AND PROCEED TO RANK 101/50 ON MARKET ROAD.
OR	
5.5.	FROM M4 RIGHT INTO WEST STREET INTO POINT ROAD, RIGHT INTO BAY TERRACE, RIGHT INTO STANGER STREET, LEFT INTO ORDNANCE ROAD, INTO LEOPARD STREET, INTO WARWICK AVENUE, RIGHT INTO ALICE STREET, RIGHT INTO MARKET ROAD AND PROCEED TO RANK 101/50 ON MARKET ROAD AND RETURN SUBSTANTIALLY ALONG THE SAME ROUTE IN REVERSE.
5.6.	FROM M4 LEFT INTO MOORE ROAD OFF RAMP INTO WARWICK AVENUE, RIGHT INTO ALICE STREET, RIGHT INTO GREY STREET, RIGHT INTO QUEEN STREET AND PROCEED TO RANK ON QUEEN OUTSIDE THE CATHEDRAL, RANK 101 AND RETURN SUBSTANTIALLY ALONG THE SAME ROUTE IN REVERSE .
	5.1. F CLOS MAYI DRIV PASS STRE KING 5.2. M D IN P 5.3. 5.4. 5.4. OR 5.5.

		transport Department: Transport Province of KwaZulu-Natal		GAZETTE LGKZNG19-2018- AUG REGION: ALL
1)	Application I	Number: APP0101734	2)	Gazette Number: LGKZNG19-2018-AUG
3)	ID NO. 1999/	MAHARAJS COACH & BUS HIRE CC 005651/23 NOT AVAILABLE	4)	Applicant Address: P O BOX 7924 CUMBERWOOD KWAZULU NATAL 3235
5)	Existing Lice ID NO. 59031	ence Holder: D MAHARAJ 25193086	6)	Existing Licence Holder Address: P O BOX 7924 CUMBERWOOD KWAZULU NATAL 3235
7)	Type of appli CONVERSIO	ication: NORMAL TRANSFER AND N	8)	Operating Licence Number: 257972
9)	Vehicle Type	: BUS	10)	1 X 65 (SEATED) + 0 (STANDING)
11)	Region: UMC	GUNGUNDLOVU		
12.1	AS PER A	NNEXURE ATTACHED VARIOUS BUS R	OUTES N	IAHARAJ COACH AND BUS HIRE

-

	transport Department: Transport Province of KwaZulu-Natal		GAZETTE LGKZNG19-2018- AUG REGION: ALL
1)	Application Number: APP0099752	2)	Gazette Number: LGKZNG19-2018-AUG
3)	Applicant: NM ZULU ID NO. 9105035568086 Association: NOT AVAILABLE	4)	Applicant Address: PO BOX 700 ULUNDI 3838
5)	Existing Licence Holder: NOT APPLICABLE ID NO. NOT APPLICABLE	Ξ 6)	Existing Licence Holder Address: NOT APPLICABLE
7)	Type of application: NEW OPERATING LIC	ENCE 8)	Operating Licence Number: NOTAVAILABLE
9)	Vehicle Type: OTHER	10)	1 X 0 (SEATED)
11)	Region: ZULULAND		
12.	LEFT TO MBELEBENI STREET TO PICK NTABANKULU AT B-NORTH THEN TAKI ISIPHEZI STREET. THEN TAKE LEFT TO THEN TAKE LEFT 200M TO THATHANG BHEKUZULU TO PICK THEN RIGHT TO	UP AND THEN BAG E LEFT TO KING BH D IZINYOSI STREET IZE STREET TO PIO JOIN CFCR CHURO IOIN R66 THEN TAM	CH THEN TAKE LEFT TO JOIN R66 THEN TAKE CE RIGHT NEAR CALTEX GARAGE THEN RIGHT

		transport Department: Transport Province of KwaZulu-Natal		GAZETTE LGKZNG19-2018- AUG REGION: ALL		
1)		Number: APP0101924	2)	Gazette Number: LGKZNG19-2018-AUG		
3)	ID NO. 20171	MNGINDI BUS SERVICES (PTY) LTD 7220607 NOT AVAILABLE	4)	Applicant Address: P.O BOX 7247 MADADENI 2951		
5)	Existing Lice ID NO. NOT A	nce Holder: NOT APPLICABLE APPLICABLE	6)	Existing Licence Holder Address: NOT APPLICABLE		
7)	Type of appli	cation: NEW OPERATING LICENCE	8)	Operating Licence Number: NOTAVAILABLE		
9)	Vehicle Type	: OTHER	10)	1 X 56 (SEATED) + 17 (STANDING)		
11)						
	9) Vehicle Type: OTHER 10) 1 X 56 (SEATED) + 17 (STANDING)					

	transport GAZETTE Department: LGKZNG19-2018- Transport AUG Province of KwaZulu-Natal REGION: ALL
1)	Application Number: APP01019752)Gazette Number: LGKZNG19-2018-AUG
3)	Applicant: LS MTHIYANE4)Applicant Address: U 238 UMLAZI TOWNSHIPID NO. 7504176046088U 238 UMLAZI TOWNSHIPAssociation: KWAMNYANDU TAXI OWNERSKWA-ZULU NATALASSOCIATION4031
5)	Existing Licence Holder: NOT APPLICABLE6)Existing Licence Holder Address: NOT APPLICABLEID NO. NOT APPLICABLENOT APPLICABLE
7)	Type of application: NEW OPERATING LICENCE 8) Operating Licence Number: LGKZN1203000943 LGKZN1203000943
9)	Vehicle Type: MINIBUS TAXI10)1 X 9-16 (SEATED) + 0 (STANDING)
11)	Region: NINGIZMU 2
12.1	FROM Z RANK JOIN ROAD 2403 TO PHASE 4.5.6.7.8, LEFT INTO ROAD 2456 INTO ROAD 2474 AND RETURN ALONG ROAD 2456, RIGHT INTO ROAD 2403, RIGHT INTO 107159, RIGHT INTO SOUTH SPINAL ROAD, TURN INTO (MR60), UMBUMBULU ROAD TO Y SECTION PHILANI AREA AND RETURN, TURN LEFT INTO MR60, RIGHT INTO ROAD 2103 U SECTION, TURN LEFT INTO ROAD 2108, RIGHT INTO MAYIBUYE DRIVE, TURN LEFT INTO GUM TREE CRESCENT, JOIN MAYIBUYE DRIVE AND PROCEED AS PER ROUTE 5.
12.2	FROM Z RANK JOIN MKHIWANE STREET, LEFT INTO MAYIBUYE DRIVE, TURN RIGHT INTO ROAD 1603, TURN RIGHT INTO UMDLEBE ROAD, RIGHT INTO BANANA ROAD, LEFT JOIN UMDLEBE ROAD, RIGHT INTO ROAD 1603 INTO ROAD 1703, 1702, UNIT 17, TURN RIGHT, JOIN MANGOSUTHU HIGHWAY AND PROCEED AS PER ROUTE 5.
12.3	FROM Z RANK, JOIN SPINAL ROAD, TURN RIGHT INTO SIMELNANE ROAD, TURN RIGHT INTO DINIZULU GROVE, TURN RIGHT INTO BHUBESI PLACE AA, TURN RIGHT INTO NGWENYA GROVE, TURN RIGHT INTO BOYI SIMELANE AVENUE, LEFT INTO MUGABE ROAD, LEFT INTO SOUTH SPINAL ROAD AND PROCEED AS PER ROUTE 5.
12.4	FROM Z RANK, JOIN SOUTH SPINAL ROAD, TURN RIGHT INTO CHICAGO CRESCENT AA AND RETURN RIGHT INTO SOUTH SPINAL ROAD TO CC SECTION, SOUTH SPINAL ROAD, TURN INTO BHAMBATHA STREET, TURN INTO SHAKA CIRCLE (BB). TURN RIGHT INTO BHAMBATHA STREET, TURN LEFT INTO JEQE LN, TURN RIGHT INTO MAFUKUZELA STREET, TURN LEFT INTO MSQHOBOZA CRESCENT, TURN LEFT INTO MNYANDU ROAD, TURN RIGHT INTO NANDI ROAD, LEFT INTO MAFUKUZELA STREET, RIGHT INTO JEQE LN, LEFT INTO SOUTH SPINAL ROAD AND PROCEED AND PROCEED AS PER ROUTE 5.



GAZETTE LGKZNG19-2018-

REGION: ALL

AUG

Transport **Province of KwaZulu-Natal**

12.5 5.1. FROM Z RANK, JOIN SOUTH SPINAL ROAD, LEFT INTO ROAD 2631 INTO KING SENZANGAKHONA CLOSE AND RETURN RIGHT INTO SOUTH SPINAL ROAD, TURN RIGHT INTO ROAD 2403, INTO MAYIBUYE STREET, TURN LEFT INTO PHAMBILI ROAD, P SECTION, TURN RIGHT INTO MAYIBUYE DRIVE, TURN LEFT INTO ROAD 421 AND JOIN MANGOSUTHU HIGHWAY, V ROBOT, PASS EZIMBUZINI, PASS MSHIYENI HOSPITAL, PASS REUNION, JOIN M30, JOIN M4 FREEWAY TO DURBAN INTO WEST STREET TO POINT ROAD, TURN LEFT INTO FIELD STREET, TURN LEFT INTO PINE STREET, ALONG KINGSGATE TO MARKET, TO RANK 101/50 AND RETURN ALONG THE SAME ROUTE IN REVERSE. 5.2. FROM Z RANK JOIN MKHIWANE STREET, LEFT INTOMAYIBUYE DRIVE, TURN RIGHT INTO ROAD 1603, INTOEPHRAIM MDALA INTO MAPHUMULO ROAD, RIGHT INTOMANGOSUTHU HIGHWAY TO SOUTH COAST ROAD PASS WEMA, MOBENI, CLAIRWOOD, LEFT INTO EDWIN SWALES VCDRIVE RIGHT INTO SARNIA ROAD, INTO UMBILO ROAD, RIGHTINTO BEREA ROAD, LEFT INTO WARWICK AVENUE, RIGHT INTO ALICE STREET, RIGHT INTO MARKET ROAD AND PROCEED TO MARKET RANK 101/50, AND RETURN. 5.3. FROM MANGOSUTHU HIGHWAY, RIGHT INTO ROAD NO.12 AND PROCEED TURNING LEFT INTO EZIMBUZINI TAXI RANK OR PROCEED JOINING OLD SOUTH COAST ROAD, RIGHT INTO SOUTH COAST ROAD, PROCEED TO JOIN M4 INKOSI ALBERTLUTHULI FREEWAY AND PROCEED TO RANK 101/50. 5.4. FROM MANGOSUTHU HIGHWAY TURN LEFT INTO OFF RAMP "TO MSHIYENI HOSPITAL AND TURNING LEFT INTO AN ONRAMP TO MANGOSUTHU HIGHWAY INTO SOUTH COAST ROAD AND PROCEED TO THE M4 (INKOSI ALBERT LUTHULI FREEWAY). LEFT INTO MOORE ROAD OFF RAMP INTO WARWICK AVENUE, RIGHT INTO ALICE STREET, RIGHT INTO MARKET ROAD AND PROCEED TO RANK 101/50 ON MARKET ROAD. ALTERNATIVE 5.5. FROM M4 RIGHT INTO WEST STREET INTO POINT ROAD, RIGHT "INTO BAY TERRACE, RIGHT INTO STANGER STREET, LEFT INTO ORDNANCE ROAD, INTO LEOPARD STREET, INTO WARWICK AVENUE, RIGHT INTO ALICE STREET, RIGHT INTO MARKET ROAD AND PROCEED TO RANK 101/50 ON MARKET ROAD AND RETURN SUBSTANTIALLY ALONG THE SAME ROUTE IN REVERSE. 5.6. FROM M4 LEFT INTO MOORE ROAD OFF RAMP INTO WARWICK "AVENUE, RIGHT INTO ALICE STREET, RIGHT INTO GREYSTREET, RIGHT INTO QUEEN STREET AND PROCEED TO RANK ON QUEEN OUTSIDE THE CATHEDRAL, RANK 101 AND RETURN SUBSTANTIALLY ALONG THE SAME ROUTE IN REVERSE.

			transport Department: Transport Province of KwaZulu-Natal		GAZETTE LGKZNG19-2018- AUG REGION: ALL
1)	Ар	plication N	Number: APP0101994	2)	Gazette Number: LGKZNG19-2018-AUG
3)	ID As	NO. 77020	KWA-MASHU TAXI OWNERS	4)	Applicant Address: J292 MDONI ROAD KWAMASHU 4360
5)		isting Lice NO. 56031	nce Holder: ZP SIBISI 55814086	6)	Existing Licence Holder Address: 59 RISEGATE SOUTHGATE PHOENIX 4068
7)		pe of appl i ANSFER	cation: RENEWAL AND NORMAL	8)	Operating Licence Number: LGKZN1403000635
9)	Ve	hicle Type	: MINIBUS	10)	1 X 9 (SEATED) + 0 (STANDING)
11)	Re	gion: GRE	ATER NORTH		
12.1		SHEPSTC	ELA ROAD, INANDA ROAD, INANDA HIGHWA NE ROAD, INTO BEVISS ROAD, RIGHT INTO RIGHT INTO HILL STREET AND PROCEED T	D OLE	GHT INTO THE M19, ALONG M19, LEFT INTO D MAIN ROAD (M31), LEFT INTO CROMPTON IE TAXI RANK IN HILL STREET.
12.2		THE M19,	ALONG M19, LEFT INTO SHEPSTONE ROAD	D, INT	IANDA ROAD, INANDA HIGHWAY, RIGHT INTO O BEVISS ROAD, RIGHT INTO OLD MAIN ROAD STREET AND PROCEED TO THE TAXI RANK IN
12.3		FROM KW	/AMASHU SECTIONS C,D,& B,K & J AND L 8	MTC) DURBAN
		2.1 C, D &	B:		
		ROAD, LE INTO WES DUTCH R	STERN FREEWAY (N3) ALONG WESTERN F	ROAI REEW	SIPINGO ROAD, LEFT INTO AMANZIMTOTI D, INTO INANDA HIGHWAY, RIGHT INTO N2, VAY (N3), LEFT TO BEREA ROAD NORTH, OLD T, LEFT INTO COMMERCIAL, LEFT INTO FIELD
		ALTERNA	TIVELY.		
		FROM CO	MMERCIAL ROAD, RIGHT GARDNER STRE (.	ET, RI	IGHT INTO PINE STREET INTO WESTERN
		ALTERNA	TIVELY.		
		MALANDE	ELA ROAD, M25, N2, INTO WESTERN FREEV	VAY (I	N3).
		2.2 K & J			
		ROAD, LE UNDLONE INTO N2 I BEREA RO	ET INTO MCAKA ROAD, LEFT INTO MKHIW. DLO ROAD, RIGHT INTO MALANDELA ROAD NTO WESTERN FREEWAY (N3) EAST BOUN	ANE F), INAI ID, AL E STF	NDA ROAD, INTO INDANDA HIGHWAY, RIGHT ONG TO WESTERN FREEWAY (N3), LEFT TO REET, RIGHT INTO GREY STREET, LEFT INTO
		ALTERNA	TIVELY		
		FROM CO		STRE	ET, RIGHT INTO PINE STREET TO WESTERN
		ALTERNA	TIVELY.		
		MALANDE	ELA ROAD, M25, N2, INTO WESTERN FREEV	VAY (I	N3).
		2.3. L & M	:		
		BHEJANE	ROAD, RIGHT INTO HLOBANE ROAD, LEFT	INTC	D LUTHULI ROAD, RIGHT INTO ZULU ROAD,

		transport Department: Transport Province of KwaZulu-Natal	GAZETTE LGKZNG19-2018- AUG REGION: ALL
	HIGHWAY (N3), LEF	O NTOMBELA ROAD, RIGHT INTO MALANDELA ROAD, INTO INANDA R ′, RIGHT INTO N2 WESTERN FREEWAY (N3) EAST BOUND, ALONG TC T TO BEREA ROAD, INTO OLD DUTCH ROAD, ALICE STREET, RIGHT II //MERCIAL, LEFT INTO FIELD STREET, TO SOLDIER'S WAY TAXI RANK	WESTERN FREEWAY
	ALTERNA	TIVELY.	
	FROM CO	MMERCIAL ROAD, RIGHT INTO GARDNER STREET, RIGHT INTO PINE Y.	STREET TO WESTERN
	ALTERNA	TIVELY.	
	MALANDE	ELA ROAD, M25, N2, INTO WESTERN FREEWAY (N3).	
	ALTERNA	TIVELY.	
	ROAD, IN INTO NTO FREEWAY INTO OLD	DAD, LEFT INTO PHITHI, INTO MDONI ROAD, NYALA, INTO MBONDWE TO MKHWANAZI ROAD, LEFT INTO MAKHATHINI ROAD, LEFT INTO MI OMBELA ROAD INTO INANDA ROAD, INTOINANDA HIGHWAY, RIGHT IN Y (N3) EAST BOUND, ALONG TO WESTERN FREEWAY (N3), LEFT TO E D DUTCH ROAD, ALICE STREET, RIGHT INTO GREY STREET, LEFT INT D STREET, TO SOLDIER'S WAY TAXI RANK.	ANGENI ROAD, LEFT ITO N2 INTO WESTERN BEREA ROAD NORTH,
	ALTERNA	TIVELY.	
	FROM CO	MMERCIAL ROAD, RIGHT INTO GARDNER STREET, RIGHT INTO PINE {.	STREET TO WESTERN
	ALTERNA	TIVELY.	
	MALANDE	ELA ROAD, M25, N2 INTO WESTERN FREEWAY (N3).	
12.4	ALONG M ALONG TI	PROVED TAXI RANK IN KWA-MASHU TO APPROVED TAXI RANK IN ST ALANDELA ROAD, RIGHT INTO M25, LEFT INTO THE N2, ALONG THE HE M41 RIGHT INTO WICK STREET, LEFT INTO IRELAND STREET, RIG TO R102, PROCEED ALONG R102, PROCEED ALONG R102 TO STANG	N2 LEFT INTO M41, GHT INTO WICK STREET,

		transport Department: Transport Province of KwaZulu-Natal		GAZETTE LGKZNG19-2018- AUG REGION: ALL	
1)	Application 1	Number: APP0102087	2)	Gazette Number: LGKZNG19-2018-AUG	
3)	Applicant: SI ID NO. 67012	P MNCUBE 75354089 OSIZWENI UTRECHT B.TAXI	4)	Applicant Address: P.O BOX 25453 NEWCASTLE 2940	
	Existing Lice ID NO. NOT A	nce Holder: NOT APPLICABLE APPLICABLE	6)	Existing Licence Holder Address: NOT APPLICABLE	
7)	Type of appli	ication: NEW OPERATING LICENCE	8)	Operating Licence Number: 1250395	
9)	Vehicle Type	: MINIBUS TAXI	10)	1 X 9-16 (SEATED) + 0 (STANDING)	
- '	Region: AMA				
12.1		WCASTLE TAXI RANK, LEFT KIRKLA EE TAXI RANK AND RETURN.	AND RIGHT A	LLEN STREET RIGHT N11 LEFT R621 LEFT R68	
12.2		RECHT TAXI RANK INTO R34, INTO EKKER STREET TO TERMINAS STRE		N11, INTO ALLEN STREET,RIGHT INTO IK IN NEWCASTLE.	
12.3		WCASTLE TAXI RANK, LEFT KIRKLA TO CHURCH STREET TO PIETERMA		LLEN STREET, RIGHT N11, LEFT INTO N3 AXI RANK AND RETURN.	
12.4		WCASTLE TAXI RANK, LEFT INTO K LEFT TO R33 VRYHEID TAXI RANK		GHT ALLEN STREET LEFT MR483 RIGHT R34 N.	
12.5		FROM NEWCASTLE TAXI RANK, LEFT KIRKLAND, RIGHT ALLEN STREET, LEFT N11, RIGHT MR483, RIGHT R34 LEFT R33 ONTO R69 RIGHT INTO R618 TO NONGOMA TAXI RANK AND RETURN.			
12.6	LEFT OAP	FROM NEWCASTLE TAXI RANK TERMINUS STREET, LEFT KIRKLAND STREET, RIGHT ALLEN STREET, LEFT OAK STREET (ARBOR PARK), LEFT ALBERT WESSELS, RIGHT HARDWICK, LEFT ALLEN, LEFT KIRKLAND TO TAXI RANK.			
12.7	ONTO HA LINK STR	FROM NEWCASTLE TAXI RANK, RIGHT INTO SUTHERLAND STREET, RIGHT INTO KIRKLAND STREET, ONTO HATHORN STREET, LEFT PANORAMA DRIVE, LEFT BOUNDRY ROAD (LENNOXTON), RIGHT INTO LINK STREET, INTO HOSPITAL STREET, LEFT INTO SUTHERLAND STREET, RIGHT INTO TERMINUS STREET TAXI RANK NEWCASTLE AND RETURN.			
12.8	STREET, VAN ECK	RIGHT INTO DRAKENSBERG, LEFT STREET, LEFT INTO AQUAMARINE	INTO TUGEL/ STREET, RIG	TINTO KIRKLAND STREET, LEFT INTO ALLEN A STREET (INCANDU PARK), RIGHT INTO HJ HT AMETHYST STREET, RIGHT GHT INTO ALLEN STREET TAXI RANK	
12.9		R SERVICE FROM OSIZWENI/ NEWC J-NATAL ONLY.	ASTLE TAXI I	RANK TO POINTS WITHIN THE PROVINCE OF	
12.10		WCASTLE TAXI RANK LEFT KIRKLA O NKANDE ROAD TO NQUTHU TAXI		LEN STREET LEFT N11 RIGHT MR483 RIGHT ETURN.	
12.1 <i>°</i>		CE STREET LEFT INTO ALBERT STR		LLEN STREET, RIGHT N11, LEFT N3, LEFT O UMGENI ROAD DURBAN TAXI RANK AND	
12.12		WCASTLE TAXI RANK, LEFT KIRKLA T DUMBE TAXI RANK IN PAULPIETE		LLEN LEFT N11 LEFT MR483 RIGHT R34 LEFT D RETURN.	
12.1:	TURN LEF			ID STREET, TURN RIGHT INTO ALLEN STREET, GHT INTO R34, INTO THE TAXI RANK IN	
12.14	FROM OS	IZWENI TOWNSHIP ALL UNITS TO N		WNSHIP ALL SECTIONS AND RETURN.	
12.1	INTO MR4 INTO HAF	183, TURN RIGHT INTO ALBERT WE	SSELS STREE STREET, LEF	G P209 ROAD, ONTO P296 STREET, TURN LEFT ET, RIGHT INTO HARDWICK STREET, LEFT T INTO KIRKLAND STREET, RIGHT INTO NK NEWCASTLE AND RETURN	
12.10	OSIZ9 ST RIGHT IN LEFT INT	REET, ONTO OSIZ7 STREET, TURN TO N11 STREET, TURN LEFT INTO A	RIGHT OSIZ5	Z8 STREET, INTO OSIZ10 STREET, TURN LEFT STREET, TURN LEFT INTO MR483, TURN SELS STREET, RIGHT INTO ALLEN STREET, ER STREET, RIGHT INTO TERMINUS STREET	

	transport Department: Transport Province of KwaZulu-Natal	GAZETTE LGKZNG19-2018- AUG REGION: ALL
12.17	FROM GOOD HOPE SUPERMARKET, BLAAUBOSCH BRS, TURN INT RIGHT INTO ALBERT WESSELS, TURN RIGHT INTO HARDWICK STR INTO ALLEN STREET, INTO KIRKLAND, RIGHT INTO VOORTREKKER STREET TAXI RANK NEWCASTLE AND RETURN	REET, LEFT INTO HARDING STREET,
12.18	FROM BOB SHOPPING CENTRE IN OSIZWENI OSIZ 8 STREET, TURI OSIZ 5 STREET, TURN LEFT INTO MR483, LEFT INTO N11 ROAD, TU TURN LEFT INTO KIRKLAND STREET, RIGHT INTO VOORTREKKER STREET TAXI RANK NEWCASTLE AND RETURN.	JRN RIGHT INTO ALLEN STREET,
12.19	FROM KHIZANI TAXI RANK IN OSIZWENI OSIZ 5 STREET, TURN RIG INTO OSIZ 3 STREET, TURN LEFT OSIZ 1 STREET, TURN LEFT INTO WESSELS STREET, TURN RIGHT INTO HARDWICK STREET, LEFT IN ALLEN STREET, TURN LEFT INTO KIRKLAND STREET, INTO VOORT TERMINUS STREET TAXI RANK NEWCASTLE AND RETURN.	O MR483, TURN RIGHT INTO ALBERT NTO HARDING STREET, RIGHT INTO
12.20	FROM KHUZANI TAXI RANK IN OSIZWENI OSIZ 7 STREET, TURN RIG LEFT INTO OSIZ5 STREET, TURN RIGHT INTO OSIZ 2 STREET, TUR LEFT INTO MR483, TURN LEFT INTO N11 ROAD, TURN RIGHT INTO KIRKLAND STREET, RIGHT INTO VOORTREKKER STREET, RIGHT IN NEWCASTLE AND RETURN.	N LEFT INTO P296 STREET, TURN ALLEN STREET, TURN LEFT INTO
12.21	FROM ENHLOKWENI SCHOOL OA 1 STREET, TURN LEFT INTO OA 2 STREET, TURN LEFT INTO P296 STREET, TURN LEFT INTO MR483, STREET, RIGHT INTO HARDWICK STREET, LEFT INTO HARDING ST LEFT INTO KIRKLAND STREET, TURN RIGHT INTO VOORTREKKER RANK NEWCASTLE AND RETURN.	TURN RIGHT INTO ALBERT WESSELS REET, RIGHT INTO ALLEN STREET,
12.22	FROM OSIZWENI POST OFFICE OSIZ3 STREET, TURN RIGHT INTO OB 2 STREET, TURN LEFT OSIZ 1 STREET, TURN LEFT INTO MR483 INTO ALLEN STREET, LEFT INTO KIRKLAND STREET, TURN RIGHT TERMINUS STREET TAXI RANK NEWCASTLE AND RETURN	3, TURN LEFT INTO N11 ROAD, RIGHT
12.23	FROM MANZANA SCHOOL ONTO OSIZ 5, LEFT INTO MR483, RIGHT RIGHT INTO ALLEN STREET, LEFT INTO KIRKLAND STREET, RIGHT TERMINUS STREET TAXI RANK NEWCASTLE AND RETURN.	
12.24	FROM KABANE SCHOOL, BLAAUBOSCH ONTO P209, LEFT INTO P29 RIGHT INTO ALLEN STREET, LEFT INTO KIRKLAND, RIGHT INTO VC STREET TAXI RANK NEWCASTLE AND RETURN.	96, LEFT MR483, LEFT INTO N11, DORTREKKER STREET TO TERMINUS
12.25	FROM DLANGALALA SHOPPING CENTRE, INVERNESS FARM, ONTO OD38 STREET, TURN LEFT INTO OSIZ5 STREET, TURN RIGHT INTO P296 STREET, TURN LEFT INTO MR483, RIGHT INTO ALBERT WESS HARDWICK STREET, LEFT INTO HARDING STREET, RIGHT INTO AL STREET, RIGHT INTO VOORTREKKER STREET TO TERMINUS STRE RETURN.) OSIZ2 STREET, TURN LEFT INTO SELS STREET, TURN RIGHT INTO LEN STREET, LEFT INTO KIRKLAND
12.26	FROM MEMEZANI STORE, JOHNSTONE FARM, TURN RIGHT INTO M WESSELS STREET, RIGHT INTO HARDWICK STREET, LEFT INTO HARDWICK STREET, LEFT INTO KIRKLAND STREET, RIGHT INTO VOORTREKKI STREET TAXI RANK NEWCASTLE AND RETURN.	ARDING STREET, RIGHT INTO ALLEN
12.27	FROM JAKALASPAN, ENYONINI CHURCH ALONG MR483, LEFT INTO STREET, INTO KIRKLAND STREET, RIGHT INTO VOORTREKKER ST STREET TAXI RANK NEWCASTLE AND RETURN.	
12.28	FROM DICKS FARM IN OSIZWENI ALONG MR483, TURN RIGHT INTO RIGHT INTO HARDWICK STREET, TURN LEFT INTO HARDING STRE LEFT INTO KIRKLAND STREET, RIGHT INTO VOORTREKKER STREE TAXI RANK NEWCASTLE AND RETURN	ET, RIGHT INTO ALLEN STREET,
12.29	FROM UMNDOZO VILLAGE MR483, TURN LEFT INTO N11 ROAD RIG KIRKLAND STREET, RIGHT INTO VOORTREKKER STREET, RIGHT IN NEWCASTLE AND RETURN.	
12.30	FROM GROOTGELUK SCHOOL, TURN LEFT ONTO P209 ROAD, ONT MR483, LEFT INTO N11 ROAD, RIGHT INTO ALLEN STREET, LEFT IN VOORTREKKER STREET, RIGHT TO TERMINUS STREET TAXI RANK	ITO KIRKLAND STREET, RIGHT INTO

	transport	GAZETTE
02	Department:	LGKZNG19-2018-
	Transport Province of KwaZulu-Natal	AUG
		REGION: ALL
12.31	FROM MAKHANYA TAXI RANK IN OSIZWENI ALONG OA75, TURN RIGHT I OSIZ1, TURN LEFT INTO MR483, TURN RIGHT INTO ALBERT WESSELS S HARDWICK STREET, LEFT INTO HARDING STREET, RIGHT INTO ALLEN S STREET, RIGHT INTO VOORTREKKER STREET TO TERMINUS STREET T RETURN.	TREET, TURN RIGHT INTO STREET, LEFT INTO KIRKLAND
12.32	FROM MAKHANYA TAXI RANK IN OSIZWENI ALONG OA75 STREET, TURN TURN RIGHT INTO OA1 STREET, TURN LEFT OSIZ3 STREET, TURN RIGH RIGHT INTO OB2 STREET, TURN LEFT INTO OSIZ1 STREET, TURN LEFT ALBERT WESSELS STREET, TURN RIGHT INTO HARDWICK STREET, TUR STREET, RIGHT INTO ALLEN STREET, LEFT INTO KIRKLAND STREET, RI STREET TO TERMINUS STREET TAXI RANK NEWCASTLE AND RETURN.	IT INTO OB77 STREET, TURN INTO MR483, TURN RIGHT INTO RN LEFT INTO HARDING
12.33	UTRECHT TO NEWCASTLE	
	FROM UTRECHT TAXI RANK INTO R34 THEN INTO MR483 THEN INTO N1 THEN RIGHT INTO VOORTREKKER STREET THEN TO TERMINAS STREE	
12.34	NEWCASTLE TO DURBAN	
	FROM NEWCASTLE TAXI RANK TURN LEFT INTO KIRKLAND THEN TURN THEN TURNS RIGHT INTO N11 THEN TURNS LEFT INTO N3 THEN TURNS THEN TURNS LEFT INTO ALBERT STREET THEN TURNS RIGHT INTO UM RANK AND RETURN.	S LEFT INTO ALICE STREET
12.35	NEWCASTLE TO NONGOMA	
	FROM NEWCASTLE TAXI RANK TURN LEFT INTO KIRKLAND THEN TURN THEN TURNS LEFT INTO N11 THEN TURNS RIGHT INTO MR483 THEN TU TURNS LEFT INTO R33 THEN ONTO R69 THEN TURNS RIGHT INTO R618 RETURN.	IRNS RIGHT INTO R34 THEN
12.36	FROM NEWCASTLE TAXI RANK, LEFT KIRKLAND, RIGHT ALLEN STREET, R68 TO DUNDEE TAXI RANK AND RETURN	, RIGHT N11, LEFT R621 LEFT
12.37	NEWCASTLE TO NQUTHU	
	FROM NEWCASTLE TAXI RANK TURN LEFT INTO KIRKLAND THEN TURN THEN TURNS LEFT INTO N11 THEN TURNS RIGHT INTO MR483 THEN TU NKANDE ROAD TO NQUTHU TAXI RANK AND RETURN.	
12.38	NEWCASTLE TO PAULPIETERSBURG	
	FROM NEWCASTLE TAXI RANK TURN LEFT INTO KIRKLAND THEN TURN TURNS LEFT INTO N11 THEN TURN LEFT INTO MR483 THEN TURN RIGH INTO R33 THEN TURN RIGHT INTO DUMBE TAXI RANK IN PAUL PIETERS	T INTO R34 THEN TURN LEFT
12.39	NEWCASTLE TO EMPANGENI	
	FROM NEWCASTLE TAXI RANK, TURN LEFT INTO KIRKLAND STREET TH STREET THEN TURN LEFT INTO N11 THEN TURN RIGHT INTO MR483 TH TO THE TAXI RANK IN EMANGENI AND RETURN.	
12.40	FROM OSIZWENI POST OFFICE ALONG OSIZ3 STREET, TURN LEFT INTO INTO OB2 STREET, TURN LEFT INTO OSIZ1 STREET, TURN LEFT INTO O MR483, LEFT INTO N11, TURN RIGHT INTO ALLEN STREET, LEFT INTO K VOORTREKKER STREET TO TERMINUS STREET TAXI RANK NEWCASTL	SIZ1 STREET, TURN LEFT INTO IRKLAND STREET, RIGHT INTO
12.41	FROM OSIZWENI TAXI RANK OB1 STREET, TURN LEFT INTO MR483, RIG STREET, RIGHT INTO HARDWICK, LEFT INTO HARDING STREET, RIGHT INTO KIRKLAND STREET, RIGHT INTO VOORTREKKER STREET, RIGHT I RANK NEWCASTLE AND RETURN.	INTO ALLEN STREET, LEFT
12.42	FROM OSIZWENI TOP RANK P209, ONTO P296 STREET, TURN LEFT INTO RIGHT INTO ALLEN STREET, INTO KIRKLAND STREET, RIGHT INTO VOO TERMINUS STREET TAXI RANK NEWCASTLE AND RETURN.	
12.43	FROM OSIZWENI HIGH SCHOOL OE27 STREET, TURN RIGHT INTO P209 INTO MR483, TURN RIGHT INTO ALBERT WESSELS STREET, TURN RIGH LEFT INTO MURCHISON STREET, RIGHT INTO VOORTREKKER STREET RANK NEWCASTLE AND RETURN.	IT INTO HARDWICK STREET,

	transport Department: Transport Province of KwaZulu-Natal	GAZETTE LGKZNG19-2018- AUG REGION: ALL
12.44	FROM OSIZWENI HIGH SCHOOL OE27 STREET, TURN RIGHT OE1 STREE RIGHT INTO P209 ROAD, ONTO P296 STREET, TURN LEFT INTO MR483, F STREET, TURN RIGHT INTO ALLEN STREET, LEFT INTO KIRKLAND STRE VOORTREKKER STREET, RIGHT TO TERMINUS STREET TAXI RANK NEW	RIGHT INTO ALBERT WESSELS ET, RIGHT INTO
12.45	FROM OSIZWENI TAXI RANK, RIGHT INTO MR483, LEFT R34, RIGHT TO U RETURN.	JTRECHT TAXI RANK AND
12.46	FROM OSIZWENI TOP RANK P209 ROAD TO KWA-MDAKANE TAXI RANK	AND RETURN.
12.47	FROM BOB SHOPPING CENTRE OSIZ8 STREET, TURN RIGHT OD17 STRE LEFT INTO OD38 STREET, RIGHT INTO OSIZ8 STREET, LEFT OSIZ7 STRE STREET, TURN LEFT INTO MR483, LEFT INTO N11 ROAD, TURN RIGHT IN STREET, RIGHT INTO VOORTREKKER STREET, TURN RIGHT TO TERMIN NEWCASTLE AND RETURN.	EET, TURN RIGHT OSIZ5 NTO ALLEN STREET, KIRKLAND
12.48	FROM OSIZWENI TOWNSHIP ALL UNITS TO MADADENI TOWNSHIP ALL S	SECTIONS AND RETURN.
12.49	FROM PICK-UP POINTS IN SETTLEMENTS SUCH AS VISHAVISHA, MOSH, DRIVE ALONG MARKED AND UNMARKED ROADS SUCH AS D965, D970, D INTO RAD NUMBER P77 THEN DRIVE ALONG AS STATED IN ROUTE 2 AB POINT.	D1101, ETC PROCEED ALONG
	REVERSE ROUTE : FROM RANK NUMBER 68A IN DURBAN DRIVE BACKWARDS AS STATED I ABOVE THEN PROCEED BACK TO THE DIFFERENT PICK-UP POINTS MEI POINTS.	
12.50	RICHMOND TO IXOPO.	
	FROM RICHMOND RANK NO2-NELSON (KPX0023) ROUTEVIA NELSON, C	CHILLEY, SHEPSTONE, MR5 TO
	OUTBOUND:FROM IXOPO ROUTE VIA MR5, SHEPSTONE, CHILLEY, NEI NO.NELSON (KPX0023).	LSON TO RICHMOND RANK
12.51	INGWAVUMA TO EKUHLEHLENI	
	FROM INGWAVUMA TO EKUHLEHLENI TURN LEFT TO P443 PAST BRIDG NONJINJIKAZI VIA MANISENI SAME ROAD D1840 PAST MASHVANE TURN RETURN BACK TO MASHAVANE TURN LEFT TO D1840 TO MANYISENI RE ROUTE.	LEFT TO KULEHLENI D1886

		transport Department: Transport Province of KwaZulu-Natal		GAZETTE LGKZNG19-2018- AUG REGION: ALL
1)	Application	Number: APP0102136	2)	Gazette Number: LGKZNG19-2018-AUG
3)	ID NO. 7711	NA MTHEMBU 015367084 I: OLD ESHOWE ROAD TAXI ASSOCIATION	4)	Applicant Address: P O BOX 1027 EMPANGENI
				3880
5)		ence Holder: NOT APPLICABLE APPLICABLE	6)	Existing Licence Holder Address: NOT APPLICABLE
7)	Type of app CAPACITY	lication: INCREASE IN CARRYING	8)	Operating Licence Number: LGKZN0703001181
9)	Vehicle Typ	e: MINIBUS	10)	1 X 22 (SEATED) + 0 (STANDING)
11)	Region: UT	HUNGULU		
12.1	NCEKWA	LD ESHOWE,PICK AND DROPS EMHLALINI ANE, NTSHIDI, QEDUSIZI, DLAMU, MATSHA I DOING THE SAME.		
12.2	OLD ESH	OWE (MEVAMHLOPHE) TO EMPANGENI.		
				ELI,QHUBANDABA, MANKWANYANENI, N DOING PICK AND DROPS TO BOXER RANK
12.3	OLD ESH	IOWE (NQOLENI) TO EMPANGENI.		
	MAKHEH	IISI, DLANGUBO, FASIMBA, KWAMTHEMBU ILE, NTSHELUNTSHELU, MNGAMPONDO T OP DOING THE SAME.		ADAYI, NOMNYAKA, OYEMENI, NGODINI, ER RANK, EMPANGENI DIRECT AND RETURN
	ALTERN	ATIVE ROUTE TO EMPANGENI.		
		EFT WEIGHTMON, STRAIGHT ALONG BIYEL GERS, BACK TO THE RANK.	A STR	EET, TURN RIGHT BRYNE STREET, DROP OFF

		transport Department: Transport Province of KwaZulu-Natal			GAZETTE LGKZNG19-2018- AUG REGION: ALL
1)	Application	Number: APP0102178	2)	Gazette Number: LG	KZNG19-2018-AUG
3)	ID NO. 7512	: MLABA & MKHIZWANE TAXI	4)	Applicant Address: D944 MPUMALANGA TOW HAMMERSDALE 3700	'NSHIP
5)	Existing Lic ID NO. 6206	ence Holder: FJ GUMEDE 125645082	6)	Existing Licence Ho PO BOX 115 INCHANGA KWA-ZULU NATAL 3670	lder Address:
7)	Type of app	lication: NORMAL TRANSFER	8)	Operating Licence N LGKZN1503001639	umber:
9)	Vehicle Typ	e: MINIBUS	10)	1 X 15 (SEATED) + 0	(STANDING)
11)	Region: DUI	RBAN WEST			
12.1	2.1 NO 9 TAXI RANK TO PINETOWN. FROM TAXI RANK ON D1002, TURN RIGHT D1002 BECOMING D1004, TURN LEFT R103 PASS BOTHAS HILL, HILLCREST, TURN LEFT M13, PASS GILLITS, MAYTIME STORES, FIELDS HILL, TURN LEFT OLD MAIN ROAD, TURN RIGHT ANDERSON ROAD, TURN LEFT STANFIELD LANE TURN HILL STREET TAXI RANK AND RETURN TO NO. 9 ON THE SAME ROUTE.				
12.2	TURN AF RIGHT P ROAD, T	AXI RANK ON D1002, TURN LEFT D1002, TU ROUND AT CATO RIDGE ABATTOIR, PROCE 245, TURN RIGHT P385, TURN LEFT N3, TU URN LEFT STANFIELD LANE, TURN RIGHT IE ROUTE.	EED ON RN LE	N EDDY HAGEN DRIVE FT OLD MAIN ROAD, 1	E, TURN LEFT P1-3 TURN FURN RIGHT ANDERSON

			transport Department: Transport Province of KwaZulu-Natal		GAZETTE LGKZNG19-2018- AUG REGION: ALL
1)	Applica	tion I	Number: APP0102181	2)	Gazette Number: LGKZNG19-2018-AUG
3)	ID NO. 5	6123 tion:	M ZUMA 15235082 CLERMONT AND KWADABEKA TAXI S.	4)	Applicant Address: A 669 KWADABEKA KWADABEKA KWA ZULU NATAL 3612
5)			ence Holder: NOT APPLICABLE APPLICABLE	6)	Existing Licence Holder Address: NOT APPLICABLE
7)	Type of	appli	ication: NEW OPERATING LICENCE	8)	Operating Licence Number: LKNKZN0113517
9)	Vehicle	Туре	: MINIBUS	10)	1 X 13 (SEATED) + 0 (STANDING)
11)	Region:	DUR	BAN WEST		
12.1	Kwa- From Dinke turn r into F Warv	Dabe Kwa elmar ight i Russe vick A	eka A to Durban -dabeka A Taxi Rank, passing KK Hostel turn n Road, joining Otto Volek Road,join Stapleton nto Grey Street turn left into West Street, turn el Street, turn left into Leopold Street, to City m	Road, left inte arket, eft into	join M13, join N3 turn right into Western Freeway, o Aliwal Street, turn left into Pine Street, turn right University Avenue turn right into Rank No. 231 Cannongate Road along N3 off ramp and using the
12.2	Route 8 A Clermont to Durban and return From Clermont Taxi Rank turn right into Clermont Road, join Posselt Road,turn left into Otto Volek Road Join Stapleton Road, turn right into M13 join N3,Western Free Way, turn right into Grey Street,turn left into West Street,turn left into Aliwal Street,turn left into Pine Street,turn right into Russel Street, turn left into Leopold Street join Market Street,University Avenue turn right into Rank No.231 Warwick Avenue and return with Warwick Avenue,turn left into Cannongate Road onto N3 off Ramp and use same route to Clermont Taxi Rank.			, turn right into Grey Street,turn left into West ght into Russel Street, turn left into Leopold Street, 31 Warwick Avenue and return with Warwick	
12.3	Route 9 A Clermont to Pinetown and return From Clermont Taxi Rank turn right into Clermont Road join Posselt Road join Shepstone Road,turn right into Crompton Street,turn right into Union Lane, turn left into Glenugie Road join Moodie Street,turn right into Hill Street into Hill Street Taxi Rank ans return with Hill Street turn left into Moodie Street join Glenugie Road,turn into Lauth Street,turn left into Crompton Street,turn left into shepstone Road join Posselt Road join Clermont turn right into North Road to Clermont Taxi Rank		gie Road join Moodie Street,turn right into Hill left into Moodie Street join Glenugie Road,turn right		
12.4	(i)Cle From Crom Richr Taxi (ii) Cl From Crom Ciern (iii) C From Crom Richr Clark	rmon Cler pton Stop ermo Cler pton nond lermo Cler pton nond	It to Westmead and return mont Taxi Rank turn into Clermont Road join F Street,turn right into Laught Street,turn left into Road,turn right into Trafford Road join Goodw and return along the same route to Clermont T int to Westmead/Metrofile and Return mont Taxi Rank turn right into Clermont Road Street, turn right into Lauth Street,turn left into Road,turn right into Trafford Road join Hillclim Taxi Rank along the same route. ont to Westmead/bakery and return mont Taxi Rank turn right into Clermont Road Street,turn right into Lauth Street,turn left into Road,turn right into Lauth Street,turn left into Road,turn right into Lauth Street,turn left into Road,turn right into Alexander Road to a designated	o Glen vood R axi Ra join Pc o Glenu b Roa join Pc Glenu co Malo	ugie Road,turn left into Old Main Road,join oad,turn left into Mahogany Road a to a designated ank. osselt Road join Shepstone Road,turn right into ugie Road,turn right into Old Main Road join d to Monza to a designated Taxi Stop and return to osselt Road Shepstone Road,turn right into

SAME SAME

Department:

Transport Province of KwaZulu-Natal GAZETTE LGKZNG19-2018-AUG REGION: ALL

12.5 Route 0 CONDITIONS GENERAL CONDITIONS APPLICABLE TO ALL ROUTES: 1).PASSENGERS MAY BE PICKED UP AND/OR SET DOWN ONLY AT DESIGNATED TAXI RANKS OR TAXI STOPS, WHICH SHALL EXCLUDE BUS STOPS 2)ON THE INBOUND TRIP TO DURBAN, NO PASSENGERS MAY BE PICKED UPEN ROUTE FROM ENTERING THE N3 UNTIL REACHING UNIVERSITY AVENUE TAXI RANK NO 231 3)ON THE TRIP TO MOLWENI WYEBANK, NO PASSENGERS MAY BE SET DOWN UNTIL REACHING M13. 4) ENTRY OR RANKING ON PRIVATE PROPERTY IS NOT PERMITTED WITHOUT THE WRITTEN PERMISSION OF THE LANDLORD, A COPY OF WHICH MUST BE SUPPLIED TO THE BOARD. 5)WITHOUT HAVING ENTERED INTO AN AGREEMENT WITH OTHER OPERATORS ON A COMMON ROUTE, AS CONTEMPLATED BY SECTION 88(2) OF ACT 2000, THE PICKING UP OR SETTING OF PASSENGERS ON SUCH AGREEMENT MUST BE SUPPLIED TO THE BOARD. 6)AT RANKS,WHETHER ON-STREET OR OFF-STREET,ONLY THE TAXIS THAT CAN BE ACCOMADATED IN THE DEMARCATED AREA MAY OCCUPY THE RANK. EXCESS VEHICLES MUST HOLD ELSEWHERE. 7)RANK PERMITS OR LETTERS OF AUTHORITY MUST BE PRODUCED IN RESPECT OF ALL RANKS IN MUNICIPAL AREAS, IN PARTICULAR MAJOR TOWNS AND CITIES AND IN PARTICULAR INTER-PROVINCIAL DESTINATIONS. 8)THE ALLOCATION OF ANY ROUTE OR PORTION OF ROUTE IS SUBJECT TO THE CONDITION THAT IT HAS BEEN APPROVED AND ALLOCATED IN GOOD FAITH AND THAT SUCH ROUTE WILL BE INVALID SHOULD IT TRANSPIRE THAT THE ROUTE OR PORTION THERE OF WILL, OR HAS CAUSED CONFLICT DUE TO IT HAVING BEEN APPROVED BASED ON INCORRECT OR FALSE INFORMATION SUPPLIED TO THE BOARD OR AS RESULT OF AN ERROR.IN SUCH INSTANCE THE OPERATING LICENCE MUST BE RETURNED TO THE BOARD FOR CORRECTION. 9)THE VEHICLE MUST BE COVERED BY MOTOR VEHICLE INSURANCE AS WELL AS PERSONAL LIABILITY INSURANCE. 12.6 ROUTE 1A KWA-DABEKA A TO PINETOWN AND RETURN From Kwa- Dabeka A Taxi Rank, passing KK Hostel turn left into North Road, turn left into 3rd Avenue, joining Dinkelman Road, turn right into Shepstone road, turn right into Crompton Street, turn right into Union Lane, Turn left into Glenugie Road joining Moodie Street, turn left into Hill Street, into Hill Street Taxi Rank and return with Hill Street, turn left into Moodie Street join Glenugie Road turn right into Lauth Street, turn left into Crompton Street, turn left into Shepstone Road turn right into Dinkelman road turn left into North Road, and proceed to Kwa-Dabeka "A" Taxi Rank 12.7 ROUTE 3 A KWA-DABEKA D TO PINETOWN From Kwa Dabeka, D Taxi Rank, passing Kwa- Dabeka Clinic turn right into North Road, turn right into 3rd avenue join Dinkelman Road, turn right into Shepstone Road, turn right into Crompton Street, turn right into Union Lane, turn left into Glenugie Road join Moodie Street, turn right into Hill Street, into Hill Taxi Rank and return with Hill Street, turn left into Moodie Street join Glenugie road, turn right into Lauth Street, turn left into Crompton Street, turn left into Shepstone Road, Turn right into Dinkelman road, turn left into 1st avenue, left into North Road and proceed to Kwa Dabeka "D" Taxi Rank. 12.8 **ROUTE 4 A** KWA-DABEKA D TO DURBAN AND RETURN From Kwa Dabeka D Taxi Rang, passing Kwa-Dabeka clinic turn right into North Road, turn right into 3rd Avenue, join Dinkleman Road, join Otto Volek Road, join Stapleton Road, turn left to M13, join N3, Western Free Way, turn right into Grey Street, turn left into West Street, turn left into Aliwal Street, turn left into Pine Street, turn right into Russel Street, turn left into Leopold Street, turn right into City Market, University Avenue, turn right into Rank No. 231 Warwick Avenue and return with Warwick Avenue, turn left into Cannongate Road along N3 Off Ramp and using the same route in the opposite direction and proceed to Kwa Dabeka "D" Taxi Rank. 12.9 **ROUTE 5A** KK HOSTEL TO DURBAN AND RETURN From KK Taxi Rank turn left into North Road, turn right into 12th Street join Dinkelman road join Otto Volek road, join Stapleton Road, turn right into M13 join N3, turn right into Western Freeway, turn right into Grey Street, turn left into West Street, turn left into Ailwal Street, turn left into Pine Street, turn right into Russel Street, turn left into Leopold Street, to City Market, University Avenue, turn right into Rank No. 2317 Warwick Avenue and return with Warwick Avenue turning left into Cannongate Road along N3 Off Ramp and using the same route proceeding to KK Hostel Taxi Rank

		transport Department: Transport Province of KwaZulu-Natal		GAZETTE LGKZNG19-2018- AUG REGION: ALL
12.10	From KK Road, tur turn left ir Glenugie	A FEL TO PINETOWN Rank turn left into North Road, turn right into 12 n right into Crompton Street, turn right into Unio nto Hill Street into Hill Street Taxi Rank and retu road, turn right into Lauth Street, turn left into C elman road, turn right into 1st Avenue, turn left i	n Lane, turn left into Glenugi rn with Hill Street, turn left in rompton Street, turn left into	e road, join Moodie Street, to Moodie Street, join Shepstone Road, turn right
12.11	 ROUTE 7 A (i) KK HOSTEL TO WESTMEAD/ MOTALA FARM AND RETURN From KK Taxi Rank turn left into North Road, turn right into 12th Street, join Dinkelman Road, turn right into Shepstone Road, turn left into Crompton Street, turn right into Lauth Street, turn left into Glenugie Road, turn right into Old Main Road, Richmond Road, turn right into Trafford Street, join Goodwood Road, turn left into Mahoga road to a designated taxi stop and return along the same route to KK Taxi Rank. 			nto Glenugie Road, turn right
	From KK Road, tur Glenugie	D WESTMEAD/ METROFILE AND RETURN Taxi Rank turn left into North Road, turn right in n right into Shepstone Road, turn right into Cror Road, turn right into Old Main Road, Richmond Road to a designated taxi stop, and return alor	npton Street, turn right into L Road, turn right into Trafford	aught Street, turn left into d Street join Hillclimb Road,
	From KK Road, tur Glenugie Malcom F	D WESTMEAD/BAKERY AND RETURN Taxi Rank turn left into North Road, turn right in n right into Shepstone Road, turn right into Cror Road, turn right into Old Main Road, Richmond Road, turn right into Circuit Road, turn right into ed taxi stop, and return along the same route to	npton Street, turn right into L Road, turn right into Alexand Clark Road, turn left unto Ale	aught Road, turn left into der Road, turn left into

			transport Department: Transport Province of KwaZulu-Natal		GAZETTE LGKZNG19-2018- AUG REGION: ALL
1)	Applic	ation N	lumber: APP0102183	2)	Gazette Number: LGKZNG19-2018-AUG
3)	ID NO.	56123 iation:	M ZUMA 15235082 CLERMONT AND KWADABEKA TAXI S.	4)	Applicant Address: A 669 KWADABEKA KWADABEKA KWA ZULU NATAL 3612
5)			nce Holder: NOT APPLICABLE APPLICABLE	6)	Existing Licence Holder Address: NOT APPLICABLE
7)	Туре о	of appli	cation: NEW OPERATING LICENCE	8)	Operating Licence Number: LKNKZN0113516
9)	Vehicle	е Туре	: MINIBUS TAXI	10)	1 X 9-16 (SEATED) + 0 (STANDING)
11)			BAN WEST	_	
12.1	Kwa Froi Dinl turn into Wai sam	m Kwa kelman right in Russe rwick A ne route	nto Grey Street turn left into West Street, turn l I Street, turn left into Leopold Street, to City m	Road, eft into arket, eft into	join M13, join N3 turn right into Western Freeway, o Aliwal Street, turn left into Pine Street, turn right University Avenue turn right into Rank No. 231 Cannongate Road along N3 off ramp and using the
12.2	Cler Fron Staj Stre join	m Cleri pleton l eet,turn Marke	Road, turn right into M13 join N3,Western Free	e Way, turn rig No.23	ght into Russel Street, turn left into Leopold Street, 31 Warwick Avenue and return with Warwick
12.3	Cler From Cro Stre into turn	m Cleri mpton eet into Lauth	Street,turn right into Union Lane, turn left into Hill Street Taxi Rank ans return with Hill Street	Glenu et turn	osselt Road join Shepstone Road,turn right into gie Road join Moodie Street,turn right into Hill left into Moodie Street join Glenugie Road,turn right epstone Road join Posselt Road join Clermont Road
12.4	(i)C Froi Cro Ricl Tax (ii) (Froi Cro Ricl (iii) Froi Cro Ricl Clai	m Cleri mpton hmond ti Stop a Clermo m Cleri mpton Clermo m Cleri mpton hmond	t to Westmead and return mont Taxi Rank turn into Clermont Road join F Street,turn right into Laught Street,turn left into Road,turn right into Trafford Road join Goodw and return along the same route to Clermont T nt to Westmead/Metrofile and Return mont Taxi Rank turn right into Clermont Road j Street, turn right into Lauth Street,turn left into Road,turn right into Trafford Road join Hillclim Faxi Rank along the same route. ont to Westmead/bakery and return mont Taxi Rank turn right into Clermont Road j Street,turn right into Lauth Street,turn left into Road,turn right into Lauth Street,turn left into Road,turn right into Alexander Road,turn left into Road,turn right into Alexander Road to a designated	o Gleni ood R axi Ra join Pc Glenu b Roa join Pc Glenu o Malc	ugie Road,turn left into Old Main Road,join oad,turn left into Mahogany Road a to a designated ank. osselt Road join Shepstone Road,turn right into ugie Road,turn right into Old Main Road join d to Monza to a designated Taxi Stop and return to osselt Road Shepstone Road,turn right into

	transport	0 A 7FTTF
	transport Department: Transport	GAZETTE LGKZNG19-2018-
	Province of KwaZulu-Natal	AUG REGION: ALL
12.5	Route 0	REGION: ALL
	CONDITIONS GENERAL CONDITIONS APPLICABLE TO ALL ROUTES: 1).PASSENGERS MAY BE PICKED UP AND/OR SET DOWN ONLY AT D STOPS,WHICH SHALL EXCLUDE BUS STOPS. 2)ON THE INBOUND TRIP TO DURBAN,NO PASSENGERS MAY BE PIC ENTERING THE N3,UNTIL REACHING UNIVERSITY AVENUE TAXI RAN 3)ON THE TRIP TO MOLWENI WYEBANK,NO PASSENGERS MAY BE S 4)ENTRY OR RANKING ON PRIVATE PROPERTY IS NOT PERMITTED N PERMISSION OF THE LANDLORD,A COPY OF WHICH MUST BE SUPPI 5)WITHOUT HAVING ENTERED INTO AN AGREEMENT WITH OTHER C ROUTE,AS CONTEMPLATED BY SECTION 88(2) OF ACT 2000,THE PIC PASSENGERS ON SUCH AGREEMENT MUST BE SUPPLIED TO THE B 6)AT RANKS,WHETHER ON-STREET OR OFF-STREET,ONLY THE TAX THE DEMARCATED AREA MAY OCCUPY THE RANK. EXCESS VEHICL 7)RANK PERMITS OR LETTERS OF AUTHORITY MUST BE PRODUCED MUNICIPAL AREAS, IN PARTICULAR MAJOR TOWNS AND CITIES AND PROVINCIAL DESTINATIONS. 8)THE ALLOCATION OF ANY ROUTE OR PORTION OF ROUTE IS SUB. HAS BEEN APPROVED AND ALLOCATED IN GOOD FAITH AND THAT SHOULD IT TRANSPIRE THAT THE ROUTE OR PORTION THERE OF W DUE TO IT HAVING BEEN APPROVED BASED ON INCORRECT OR FAI THE BOARD OR AS RESULT OF AN ERROR.IN SUCH INSTANCE THE O RETURNED TO THE BOARD FOR CORRECTION. 9)THE VEHICLE MUST BE COVERED BY MOTOR VEHICLE INSURANCE	KED UPEN ROUTE FROM K NO.231 ET DOWN UNTIL REACHING M13. WITHOUT THE WRITTEN LIED TO THE BOARD. PERATORS ON A COMMON KING UP OR SETTING OF OARD. IS THAT CAN BE ACCOMADATED IN ES MUST HOLD ELSEWHERE. D IN RESPECT OF ALL RANKS IN IN PARTICULAR INTER- DIN RESPECT OF ALL RANKS IN IN PARTICULAR INTER- DIN TO THE CONDITION THAT IT SUCH ROUTE WILL BE INVALID VILL,OR HAS CAUSED CONFLICT SE INFORMATION SUPPLIED TO OPERATING LICENCE MUST BE
	LIABILITY INSURANCE.	EAS WELL AS PERSONAL
12.6	ROUTE 1A KWA-DABEKA A TO PINETOWN AND RETURN From Kwa- Dabeka A Taxi Rank, passing KK Hostel turn left into North Roa Dinkelman Road, turn right into Shepstone road, turn right into Crompton S left into Glenugie Road joining Moodie Street, turn left into Hill Street, into H Street, turn left into Moodie Street join Glenugie Road turn right into Lauth S turn left into Shepstone Road turn right into Dinkelman road turn left into North "A" Taxi Rank	treet, turn right into Union Lane, Turn lill Street Taxi Rank and return with Hill Street, turn left into Crompton Street,
12.7	ROUTE 3 A KWA-DABEKA D TO PINETOWN From Kwa Dabeka, D Taxi Rank, passing Kwa- Dabeka Clinic turn right into join Dinkelman Road, turn right into Shepstone Road, turn right into Crompt turn left into Glenugie Road join Moodie Street, turn right into Hill Street, int Street, turn left into Moodie Street join Glenugie road, turn right into Lauth S turn left into Shepstone Road, Turn right into Dinkelman road, turn left into proceed to Kwa Dabeka "D" Taxi Rank.	on Street, turn right into Union Lane, o Hill Taxi Rank and return with Hill Street, turn left into Crompton Street,
12.8	ROUTE 4 A KWA-DABEKA D TO DURBAN AND RETURN From Kwa Dabeka D Taxi Rang, passing Kwa-Dabeka clinic turn right into I join Dinkleman Road, join Otto Volek Road, join Stapleton Road, turn left to right into Grey Street, turn left into West Street, turn left into Aliwal Street, tu Russel Street, turn left into Leopold Street, turn right into City Market, Unive 231 Warwick Avenue and return with Warwick Avenue, turn left into Cannon using the same route in the opposite direction and proceed to Kwa Dabeka	M13, join N3, Western Free Way, turn urn left into Pine Street, turn right into ersity Avenue, turn right into Rank No. ngate Road along N3 Off Ramp and
12.9	ROUTE 5A KK HOSTEL TO DURBAN AND RETURN From KK Taxi Rank turn left into North Road, turn right into 12th Street join join Stapleton Road, turn right into M13 join N3, turn right into Western Free left into West Street, turn left into Ailwal Street, turn left into Pine Street, turn Leopold Street, to City Market, University Avenue, turn right into Rank No. 2 Warwick Avenue turning left into Cannongate Road along N3 Off Ramp and KK Hostel Taxi Rank	eway, turn right into Grey Street, turn n right into Russel Street, turn left into 231/ Warwick Avenue and return with



Transport Province of KwaZulu-Natal



	ALCION ALL
12.10	ROUTE6 A KK HOSTEL TO PINETOWN From KK Rank turn left into North Road, turn right into 12th Street, join Dinkelman road, turn right into Shepstone Road, turn right into Crompton Street, turn right into Union Lane, turn left into Glenugie road, join Moodie Street, turn left into Hill Street into Hill Street Taxi Rank and return with Hill Street, turn left into Moodie Street, join Glenugie road, turn right into Lauth Street, turn left into Crompton Street, turn left into Shepstone Road, turn right into Dinkelman road, turn right into 1st Avenue, turn left into North Road, turn right into and into KK Taxi Rank.
12.11	 ROUTE 7 A (i) KK HOSTEL TO WESTMEAD/ MOTALA FARM AND RETURN From KK Taxi Rank turn left into North Road, turn right into 12th Street, join Dinkelman Road, turn right into Shepstone Road, turn left into Crompton Street, turn right into Lauth Street, turn left into Glenugie Road, turn right into Old Main Road, Richmond Road, turn right into Trafford Street, join Goodwood Road, turn left into Mahogany road to a designated taxi stop and return along the same route to KK Taxi Rank. (ii) KK TO WESTMEAD/ METROFILE AND RETURN From KK Taxi Rank turn left into North Road, turn right into 12th Street join Dinkelman Road, turn right into Shepstone Road, turn right into Crompton Street, turn right into Laught Street, turn left into Glenugie Road, turn right into Old Main Road, Richmond Road, turn right into Trafford Street join Hillclimb Road, to Monza Road to a designated taxi stop, and return along the same route to KK Taxi Rank. (iii) KK TO WESTMEAD/BAKERY AND RETURN From KK Taxi Rank turn left into North Road, turn right into 3rd Avenue join Dinkelman Road, turn right into Shepstone Road, turn right into 3rd Avenue join Dinkelman Road, turn right into Shepstone Road, turn right into Crompton Street, turn right into Laught Road, turn left into Glenugie Road, turn left into North Road, turn right into 3rd Avenue join Dinkelman Road, turn right into Old Main Road, Richmond Road, turn right into Laught Road, turn left into Glenugie Road, turn right into Old Main Road, Richmond Road, turn right into Laught Road, turn left into Malcom Road, turn right into Clark Road, turn left into Alexander Road, turn left into Malcom Road, turn right into Clark Road, turn left unto Alexander Road to a designated taxi stop, and return along the same route to KK Taxi Rank.

	De Tra Pro	ansport partment: nsport pvince of KwaZulu-Natal		O ccetto Number 10	GAZETTE LGKZNG19-2018- AUG REGION: ALL
1)	Application Num		2) 4)	Gazette Number: LG	KZNG19-2018-AUG
3)	Applicant: ML SE ID NO. 49031557 Association: KLII		4)	Applicant Address: P O BOX 511 EZAKHENI LADYSMITH KWAZULU-NATAL	
				3381	
5)	Existing Licence ID NO. NOT APPL	Holder: NOT APPLICABLE ICABLE	6)	Existing Licence Hol NOT APPLICABLE	der Address:
7)	Type of application	on: NEW OPERATING LICENCE	8)	Operating Licence N	umber: LKNKZN0111263
9)	Vehicle Type: MI	NIBUS	10)	1 X 15 (SEATED) + 0	(STANDING)
11)	Region: UTHUKE				
12.1	8.EZAKHENI 'I	E' SECTION TO LADYSMITH/LYELL STF	REET	TAXI RANK	
	turn left into P3 offload, proced load and offloa Street, Alternat left into King S Outbound: From Illing Roa Driefontein Roa Taxi Rank. NB: Load and the Outbound: From approved Lyell Street into	d Taxi Rank at Section 'E' Supermarket, C 33 Road, turn right into Pieters Road, turn d to Helpmekaar Road, turn left into New d, turn right into Alfred Street, turn left into tively, proceed along Alfred Street turn left teed and left into Lyell Street and turn righ ad Tax Rank, turn right into Alfred Street, f ad, turn left into D287 Road along D287 o Offload at approved areas only.	n LEF ⁻ castle o Craw t into N tinto N turn rig ffload	TO Helpmekaar Road Road and turn left into rshaw Road into Lyell S Aurchison Street offload Lyell Street Taxi Rank. Tht into Newcastle Road and load, turn left or rig Queen Street, turn righ ewcastle road turn right	, Danskraal load and Thompson Road, Illing Road treet turn left into Lyell along Murchison and turn N11, turn left into ht into Esidakeni Burford
42.2	Mabida Road,	Helpmekaar Road and turn right into Piet turn left into Chief Luthuli Street proceed t	to appi	roved taxi Rank in Secti	
12.2		E" SECTION TO PIETERS INDUSTRIAL	AKEA		
	along Moses M OR From Section "	E' Supermarket, Chief Luthuli Street turn I ladiba, turn right into Rholihlanhla Road, a E" Supermarket, Chief Albert Luthuli Stree turn left into P333 Road, along P333 Roa	along I et, turr	Rholihlanhla into Pieters n right into Moses Madib	Industrial Area.
12.3	FROM KLIPRI	RVICE: VER TAXI RANK TO POINTS WITHIN TH DR SETTING DOWN OF PASSENGERS			I-NATAL ONLY. NO

		transport Department: Transport		GAZETTE LGKZNG19-2018- AUG
CELSISE OF		Province of KwaZulu-N	Natal	REGION: ALL
12.4	CONDITIC	ONS/RESTRICTIONS		
	1. Passen Bus Stops		nd/or set down only at designated Tax	ki Rank or Taxi Stop, which shall exclude
			lewcastle, Dundee, Colenso, Greytow al of Klipriver until reaching the destina	
	3. On the Klipriver.	return trip to KKlipriver, no	o passengers may be set down until r	eaching the Magisterial District of
		r ranking on private prope d to the Board before iss		n of the Landlord, a copy of which must
	88 (2) (B)		king up or setting down of passenger	ommon route, as contemplated by section s on such route is not permitted. A copy
			ff-street, only the taxis that can be acc nust hold elsewhere at designated hol	commodated in the demarcated area may ding areas.
		ermits or letters of authori ns and cities.	ity must be produced in respect of all	ranks in municipal arrears, in particular
	allocated i has cause	n good faith and that sucl d conflict due to it having		re that the route or portion thereof will, or r false information supplied to the Board
	9. The veh	nicle must be covered by	motor vehicle insurance as well as pe	ersonal liability insurance.
12.5	39. QINIS	A TO LADYSMITH/LYELI	L STREET TAXI RANK	
	along Qini Helpmeka Road offlo Crawshaw OR From Alfre Street turr B OUTBO From Lyel Road alon along Help	sa Taxi rank ,along Qinisa sa Road turn right into Pic ar Road turn left into New ad along Illing Road turn Road into Lyell Street al ed Street turn left into Mur heft into Lyell street,along UND: I Street taxi rank turn left ig Crawshaw Road into N	eters Road along Pieters Road turn le vcastle N11 along Newcastle Road N right into Alfred Street along Alfred S long Lyell Street turn left into Lyell Str rchison Street along Murchison Street g Lyell Street turn right into Lyell Street into Queen street along Queen Street lewcastle Road N11 along Newcastle	11 turn left into Thompson Road into Illing treet turn left into Crawshaw Road along eet Taxi Rank. turn left into King Street,along King

		transport Department: Transport Province of KwaZulu-Natal		GAZETTE LGKZNG19-2018- AUG
	Source Source			REGION: ALL
1)		Number: APP0102209	2)	Gazette Number: LGKZNG19-2018-AUG
3)	Applicant: Cl ID NO. 65032 Association:	N JALI 35557086 CATOR-MANOR TAXI ASSOCIATION	4)	Applicant Address: 919 DUNBAR ROAD MAYVILLE 4091
5)	Existing Lice ID NO. NOT A	nce Holder: NOT APPLICABLE APPLICABLE	6)	Existing Licence Holder Address: NOT APPLICABLE
7)		ication: NEW OPERATING LICENCE	8)	Operating Licence Number: 1260385
9)		: MINIBUS TAXI	10)	1 X 9-16 (SEATED) + 0 (STANDING)
11)		BAN CENTRAL		
12.1	TAXI STO FROM RA BELLAIR I ROAD, LE INTO AN (ROAD SO STREET F SOLDIER: ALTERNA FROM RA FRANCOI GALE STF LEFT INTO WEST ST TO THE E RESTRIC	P) NK NO.70 ON DURBAR ROAD, ALONG DUN ROAD, RIGHT INTO JAN SMUTS HIGHWAY, FT INTO AN ONRAMP TO THE WESTERN F OFF-RAMP T BEREA ROAD NORTH, RIGHT UTH, INTO BEREA ROAD, INTO WEST STRI RIGHT INTO VICTORIA STREET TO THE EN S 'WAY BUS RANK. TIVE - ROUTE NK NO.70 ON DUNBAR ROAD ALONG DUNI S ROAD, LEFT INTO UMBILO ROAD [RIGHT REET, RIGHT INTO MOORE ROAD, LEFT IN O CANONGATE ROAD AND PROCEED TO C REET}] - LEFT INTO FIELD STREET, LEFT IN ND POINT ON VICTORIA STREET OPPOSIT	IBAR I LEFT REEV INTO EET L D OF I BAR F INTO TO WA XANON TO Q E SOI AD SC	ROAD, LEFT INTO BOOTH ROAD INTO BEREA ROAD INTO WEST STREET OR INTO ARWICK AVENUE {ALONG WARWICK AVENUE, NGATE SOUTH TAXI RANK} OR {RIGHT INTO IVEEN STREET, RIGHT INTO VICTORIA STREET LDIERS WAY BUS RANK.
12.2	FROM RA BELLAIR I ROAD, LE LEFT INT ROAD, RI PROCEEL CANONG CATO MA OFF-RAM LEFT INT ROAD AN TAXI STO VICTORIA STREET, OFF-RAM LEFT INT	ROAD, RIGHT INTO JAN SMUTS HIGHWAY, FT INTO AN ON-RAMP TO THE WESTERN F O AN OFF-RAMP TO BEREA ROAD NORTH, GHT INTO MARKET ROAD, RIGHT INTO LEC D TO THE END POINT AT CANONGATE SOL ATE ROAD SOUTH TAXI RANK (DURBAN) T NOR. INTO CANONGATE ROAD, INTO WES P TO BRICKFIELD ROAD, LEFT INTO BRICK D BELLAIR ROAD, RIGHT INTO WIGGINS RC D PROCEED TO RANK NO:70 ON DUNBAR P TO STARTING POINT: RANK NO:70 (DUNI STREET, RIGHT INTO QUEEN STREET, RI INTO CANONGATE ROAD, INTO THE WEST P TO BRICKFIELD ROAD, LEFT INTO BRICK	IBAR I LEFT FREE\ ALON DPOLI JTH T/ O STA TERN (FIELE DAD, I ERN I (FIELE DAD, I	ROAD, RIGHT INTO WIGGINS ROAD, LEFT INTO INTO BRICKFIELD ROAD, LEFT INTO RANDLES WAY, (N3), EASTBOUND, (N3), ALONG THE N3, IG BEREA ROAD NORTH, INTO OLD DUTCH D STREET, INTO CANONGATE ROAD AND AXI RANK. RETURN JOURNEY - FROM RTING POINT: RANK NO:70 (DURBAR ROAD) FREEWAY (N3), WESTBOUND, LEFT INTO AN D ROAD, RIGHT INTO JAN SMUTS HIGHWAY, LEFT INTO DUNBAR ROAD, ALONG DUNBAR D.RETURN JOURNEY - FROM VICTORIA STREET ROAD) CATO MANOR.FROM PICK UP POINT ON NTO RUSSEL STREET, LEFT INTO LEOPOLD FREEWAY (N3) WESTBOUND, LEFT INTO AN D ROAD, RIGHT INTO JAN SMUTS HIGHWAY, LEFT INTO DUNBAR ROAD, ALONG DUNBAR

	transport Department: Transport Province of KwaZulu-Natal	GAZETTE LGKZNG19-2018- AUG REGION: ALL
12.3	FROM RANK NO.70 DUNBAR ROAD, ALONG DUNBAR ROAD, CROSS OVER B VIEW ROAD, LEFT INTO SUNDERLAND ROAD, LEFT INTO UMKUBAAN DRIVE UMKUBAAN DRIVE, RIGHT INTO RIDGE VIEW ROAD, RIGHT INTO BOOTH RO ROAD, AND PROCEED ALONG BELLAIR ROAD TO THE RANK ON BELLAIR RO BELLAIR ROAD, RIGHT INTO JAN SMUTS HIGHWAY, LEFT INTO BRICKFIELD ROAD, LEFT INTO AN ON-RAMP TO THE WESTERN FREEWAY (N3), EASTBOU INTO AN OFF-RAMP TO BEREA ROAD NORTH INTO OLD DUTCH ROAD, RIGH RIGHT INTO LEOPOLD STREET, INTO CANONGATE SOUTH TAXI RANK.	E, RETURN ALONG DAD, LEFT INTO BELLAIR DAD, AND PROCEED ALONG ROAD, LEFT INTO RANDLES UND, ALONG THE N3, LEFT IT INTO MARKET STREET,
	RIGHT INTO BOTANIC GARDENS ROAD, LEFT INTO BEREA ROAD SOUTH, IN WEST STREET, LEFT INTO FIELD STREET, LEFT INTO QUEEN STREET, RIGH TO THE END POINT ON VICTORIA STREET OPPOSITE SOLDIERS WAY BUS F 4.2 OR 4.4	IT INTO VICTORIA STREET
	RETURN FROM VICTORIA STREET TAXI STOP TO STARTING POINT: RANK NO: 70 (DU MANORS. FROM PICK UP POINT ON VICTORIA STREET, RIGHT INTO QUEEN STREET, I STREET, LEFT INTO LEOPOLD STREET, INTO CANONGATE ROAD INTO THE WESTBOUND, LEFT INTO AN OFF-RAMP TO BRICKFIELD ROAD, LEFT INTO E JAN SMUTS HIGHWAY, LEFT INTO BELLAIR ROAD, RIGHT INTO WIGGINS RO ROAD, ALONG DUNBAR ROAD AND PROCEED TO RANK NO: 70 DUNBAR.	RIGHT INTO RUSSEL WESTERN FREEWAY (N3), BRICKFIELD, RIGHT INTO
	INTO GALE STREET, RIGHT INTO MOORE ROAD, LEFT INTO WARWICK AVEN AVENUE, LEFT INTO CANONGATE ROAD AND PROCEED TO CANONGATE SO RETURN AS PER 4.2	
	FROM CANONGATE SOUTH TAXI RANK, INTO CANONGATE ROAD, INTO WES WESTBOUND, LEFT INTO CANONGATE ROAD, INTO AN OFF-RAMP TO BRICH JAN SMUTS HIGHWAY, LEFT INTO BELLAIR ROAD PROCEED LEFT INTO BOO RIDGE VIEW ROAD, LEFT INTO SUNDERLAND ROAD, LEFT INTO UMKUBAAN UMKUBAAN DRIVE, RIGHT INTO RIDGE VIEW ROAD, ACROSS BOOTH ROAD PROCEED TO RANK NO: 70 ON DUNBAR ROAD.	KFIELD ROAD, RIGHT INTO OTH ROAD, LEFT INTO I DRIVE, RETURN ALONG
12.4	ALTERNATIVELY FROM SOLDIERS WAY TAXI RANK, RIGHT INTO FIELD STREET, LEFT INTO L LEOPOLD STREET, INTO CANNONGATE ROAD, INTO THE N3, WESTBOUND, ON- RAMP TO THE N2, ALONG THE N2, LEFT INTO INANDA ROAD OFF RAMP (M21), INTO INANDA HIGHWAY AND CONTINUE AS PER ANY OF THE ABOVE	ALONG THE N3, INTO THE , LEFT INTO INANDA ROAD
12.5	FROM CATO MANOR TO POINT WITHIN PROVINCE OF KZN ONLY. NO PICKI OF PASSENGERS AN ROUTE.	NG UP OR SETTING DOWN

		transport Department: Transport	-	GAZETTE LGKZNG19-2018- AUG
**************************************	SAUE	Province of KwaZulu-Na	tal	REGION: ALL
12.6	ENSIMBI	NI (PUTNEY PLACE) TO D	URBAN (VICTORIA STREET TAXI STOP).	
	PLACE/ST DUNBAR HIGHWAY WESTERI NORTH, F INTO WES	TAFFORD CRESCENT, AL ROAD, RIGHT INTO WIGG Y LEFT INTO BRICKFIELD N FREEWAY (N3)EASTBO RIGHT INTO BOTANIC GAI ST STREET, LEFT INTO FI	HE INTERSECTION OF NUBIAN AVENUE AN ONG NUBIAN AVENUE, LEFT INTO BOROUG SINS ROAD, LEFT INTO BELLAIR ROAD, RIG ROAD, LEFT INTO RANDLES ROAD, LEFT IN UND, ALONG THE N3, LEFT INTO AN OFF-R RDENS ROAD, LEFT INTO BEREA ROAD SO IELD STREET, LEFT INTO QUEENS STREET CTORIA STREET OPPOSITE SOLDIER'S WA	GH ROAD, LEFT INTO HT INTO JAN SMUTS NTO AN ON-RAMP TO THE AMP TO BEREA ROAD UTH, INTO BEREA ROAD , RIGHT INTO VICTORIA
	ALTERNA	ATIVE		
	PLACE/ST DUNBAR INTO BER WARWICH CANONG/ QUEEN S SOLDIER' (CANONG/ AVENUE ROAD, LE WESTER! NORTH, II CANONG/	TAFFORD CRESCENT, AL ROAD, LEFT INTO BOOTH REA ROAD INTO WEST ST (AVENUE {ALONG WARV ATE SOUTH TAXI RANK} (TREET, RIGHT INTO VICT S WAY BUS RANK. INWA BATE SOUTH TAXI RANK) AND PUTNEY PLACE/STA AND PUTNEY PLACE/STA ST INTO DUNBAR ROAD, N FREEWAY(N3), EASTBO NTO OLD DUTCH ROAD, I ATE ROAD AND PROCEE	THE INTERSECTION OF NUBIAN AVENUE AN ONG NUBIAN AVENUE, RIGHT INTO BOROL I ROAD, INTO FRANCOIS ROAD, LEFT INTO REET OR INTO GALE STREET, RIGHT INTO VICK AVENUE, LEFT INTO CANONGATE RO OR RIGHT INTO WEST STREET} LEFT INTO 'ORIA STREET TO THE END POINT ON VICT RD JOURNEY - FROM ENSIMBINI (PUTNEY FROM THE STARTING POINT AT THE INTER FROM THE STARTING POINT AT THE INTER FROM THE STARTING POINT AT THE INTER FROM THE STARTING POINT AT THE INTO RIGHT INTO WIGGINS ROAD, LEFT INTO A OUND, ALONG THE N3, LEFT INTO AN OFF-F RIGHT INTO MARKET ROAD, RIGHT INTO LE D TO THE END POINT AT CANONGATE ROA LONG BEREA ROAD SOUTH AND WEST ST	JGH ROAD, RIGHT INTO UMBILO ROAD (RIGHT MOORE ROAD, LEFT INTO AD AND PROCEED TO FIELD STREET, LEFT INTO 'ORIA STREET OPPOSITE PLACE) TO DURBAN SECTION OF NUBIAN UE, LEFT INTO BOROUGH N ON-RAMP TO THE RAMP TO BEREA ROAD EOPOLD STREET, INTO AD SOUTH TAXI RANK.
			LONG BEREA ROAD SOUTH AND WEST ST	
	ROAD, IN ROAD, LE RIGHT IN NUBIAN A PUTNEY F RETURN	TO THE WESTERN FREE FT INTO BRICKFIELD RO TO WIGGINS ROAD, LEFT VENUE AND PROCEED T PLACE AND STAFFORD C JOURNEY - FROM VICTO	RIA STREET TAXI STOP TO STARTING POIN	F-RAMP TO BRICKFIELD FT INTO BELLAIR ROAD, IGH ROAD, RIGHT INTO OF NUBIAN AVENUE AND
12.7	САТО МА	NOR TO ALBERT LUTHUL	LI HOSPITAL	
	ROAD, RI BOWOOD ROAD AN MNGADI (RIDGEVIE TO RIDGE ROAD, LE RIGHT TC GRANBY AUM ROA	GHT TO LEY ROAD, LEFT OCRESCENT, LEFT TO UF D RETURN ON ZWELABA CIRCLE, RIGHT TO UMKH W ROAD, RIGHT TO RUS VIEW ROAD, LEFT TO BO FT TO RIDGEVIEW ROAD OSUNDERLAND ROAD, LE PLACE, RETURN ON THE D, LEFT TO SUNDERLAN	IN CATO MANOR INTO SUNDERLAND ROAD TO BOWOOD CRESCENT, LEFT TO REDMO PHILL ROAD, LEFT TO UMKHUMBANE DRIVE SHA ROAD, RIGHT TO UMKHUMBANE DRIVE UMBANE DRIVE AND RETURN ON UMKHUE SEL MNGOMEZULU AND RETURN ON UMKHUE SEL MNGOMEZULU AND RETURN ON THE CIRC O, RIGHT TO SUNDERLAND ROAD, RIGHT TO EFT TO AUM ROAD, RIGHT TO BOWOOD CF CIRCLE OF GRANBY CRESCENT, LEFT TO D, RIGHT TO BOOTH ROAD, RIGHT TO BEL LI TAXI RANK AND RETURN ON THE SAME I	DR ROAD, RIGHT TO E, RIGHT TO ZWELABASHA PE, RIGHT TO ZWELABASHA PANE DRIVE, LEFT TO SEL MNGOMEZULU, LEFT CLE OF BOTHI DLADLA O BRAMCOTE ROAD, RESCENT, RIGHT TO BOWOOD ROAD, LEFT TO LAIR ROAD, LEFT TO

		transport Department: Transport Province of KwaZulu-Natal		GAZETTE LGKZNG19-2018- AUG REGION: ALL
12.8	САТО МА	NOR TO PINETOWN		
	ROAD, LE	FT TO JAN SMUTHS AVENUE, L	O MANOR RIGHT TO WIGGENS RO EFT TO ST JOHN AVENUE, RIGHT STREET, RIGHT TO HILL STREET T	TO JOSIAH GUMEDE, SET
	RETURN	ROUTE		
	CROMPTO	ON ROAD INTO M13, OFF-RAMP	O MOODIE STREET, LEFT TO CHA TO M13, OFF-RAMP TO SPINE RO ROCEED TO RANK NO. 70 IN CATO	AD, RIGHT TO ST JAMES

		transport Department: Transport Province of KwaZulu-Natal		GAZETTE LGKZNG19-2018- AUG REGION: ALL
3) A	Applicant: N D NO. 69031		2) 4)	Gazette Number: LGKZNG19-2018-AUG Applicant Address: P.O BOX 1248 MAIDSTONE KWA-ZULU NATAL 4001
5) E I	Existing Lice D NO. NOT /	ence Holder: NOT APPLICABLE APPLICABLE	6)	Existing Licence Holder Address: NOT APPLICABLE
7) 1	ype of appl	ication: NEW OPERATING LICENCE	8)	Operating Licence Number: 1270231
9) \	/ehicle Type	: MINIBUS TAXI	10)	1 X 9-16 (SEATED) + 0 (STANDING)
11) F	Region: ILEN	1BE		
12.1	TONGAA	TAXI RANK TO EMPANGENI		
	FELIXTO	T TAXI RANK ON MARKET LANE TURN L N TO R34 TURN LEFT AND PROCEED TO ARKET AND RETURN ALONG THE SAME	O THE EN	
12.2	R614,TUF	RN RIGHT INTO KWAMAZIBUKO, PASS C PASS UMVOTI AND PROCEED TO KWA-I	NISANI H	MAIN ROAD TURN LEFT TO NOODSBURG ROAD HIGH SCHOOL PROCEED INTO CROSS THE ULO TAXI RANK AND RETURN ALONG THE
12.3	SOUTH O ALONG C	N THE N2 TURN WEST ON N3 TAKE CH HURCH STREET RIGHT INTO EAST STR	URCH ST REET, LEF	SHT ONTO MAIN ROAD (R102)INTO M41 TURN REET OFF- RAMP INTO PIETERMARITZBURG FT INTO PIETERMARITZ STREET (M80) TO STREET TO N3 RETURN ALONG THE SAME
12.4	FROM TA QINISANI		URN RIG	I PICKING UP AND DROPPING OFF, PASS HT INTO R102 PROCEED TO TONGAAT WITH AT TAXI RANK.
12.5	FROM TO CHIEF AL TAXI RAN	BERT LUTHULI STREET, TURN RIGHT II	NTO BALC	T INTO R102 MAIN ROAD, TURN LEFT INTO COM STREET AND PROCEED TO STANGER ROM STANGER TO TONGAAT TAXI RANK
12.6	NOORDS	BURG ROAD,R614,PASS NEWTOWN, SE	BHUDU, F	T TO R102 MAIN ROAD, TURN LEFT AT LYING LOTUS DEPOT, MAZIBUKO, MARY NGAAT TAXI RANK ALONG THE SAME ROUTE.
12.7	WATSON (M4),LEFT RANK AL	HIGHWAY (M43) TURN LEFT ON LEO BO INTO COMPENSATION BEACH ROAD TO NG COMPENSATION BEACH ROAD RIG	oyd higf fo drief ght intc	T TO THE MAIN ROAD R102 TURN LEFT ONTO WAY (M4) TURN RIGHT INTO BALLITO DRIVE ONTEIN TAXI RANK .FROM DRIEFONTEIN TAXI HAWKINS ROAD BALLITO DRIVE (M4) RIGHT INTO MARKET ROAD TO TONGAAT TAXI
12.8	HIGHWAY		EFT AT D	T AT MAIN ROAD (R102) RIGHT AT WATSON OLPHIN AVENUE, LEFT AT SOUTH BEACH E ROUTE.
12.9	FROM TC	NGAAT TO BHAMSHELA		
		ET LANE TURN LEFT AT ROBOT TO R10 D PROCEED TO BHAMSHELA TAXI RAN		ROAD TURN LEFT R614 TAKE NOORDSBURG
12.10	TONGAA	T TO CHIBINI		
	NOODSB		AXI RANK	T INTO R102 MAIN ROAD TURN LEFT INTO (TURN RIGHT PASS DEDA SCHOOL AND NG THE SAME ROUTE.

	transport Department: Transport Province of KwaZulu-Natal	GAZETTE LGKZNG19-2018- AUG
12.11	CHIBINI TO TONGAAT	REGION: ALL
	FROM CHIBINI TAXI RANK PASS QALAKAHLE HIGH SCHOOL VIA NA NSUZE POLICE STATION PASS KWAMAZIBUKO PROCEEDING WITH TO R102 MAIN ROAD TO TONGAAT TAXI RANK AND RETURN ALONG	R614 TO FAIRBREEZE TURN RIGHT
12.12	BHAMSHELA TO KWA-MAPHUMULOFROM BHAMSHELA TAXI RANK STATION LEFT TURN TO QINISANI SCHOOL CROSS THE BRIDGE TO TOWARDS KWA-MAPHUMULO TAXI.	
12.13	FROM R614 ROAD PASS GLENSIDE FAWN LEAS STRAIGHT TO DAL ALONG THE SAME ROUTE. RANK RETURN ALONG THE SAME ROUT	
12.14	CONDITIONS 1.PASSENGERS MAY BE PICKED UP AND/ OR SET DOWN ONLY AT STOPS, WHICH SHALL EXCLUDE BUS STOPS. 2. ENTRY OR RANKING ON PRIVATE PROPERTY IS NOT PERMITTEL PERMISSION OF THE LANDLORD, A COPY OF WHICH MUST BE SUF 3. WITHOUT HAVING ENTERED INTO AN AGREEMENT WITH OTHER ROUTE AS CONTEMPLATED BY SECTION 88(2)(B) OF ACT22 OF 200 DOWN OF PASSENGERS ON SUCH ROUTE IS NOT PERMITTED. A C BE SUPPLIED TO THE BOARD. 4. AT RANKS WHETHER ON-STREET OR OFF-STREET ONLY THE TA IN THE DEMARCATED AREA MAY OCCUPY THE RANK. EXCESS VEH	D WITHOUT THE WRITTEN PPLIED TO THE BOARD. OPERATORS ON A COMMON THE PICKING UP OR SETTING OPY OF SUCH AGREEMENT MUST
12.15	FROM TONGAAT TAXI RANK ON MARKET LANE TURN LEFT INTO R1 NOODSBURG ROAD R614 TURN RIGHT KWAMAZIBUKO PASS QINIS CROSS THE BRIDGE PROCEED TO UMVOTI TAXI RANK RETURN AL	SANI HIGH SCHOOL STRAIGHT AND
12.16	FROM TONGAAT TAXI RANK TO BELVEDERE ON MARKET LANE TURN RIGHT INTO MAIN ROAD R102 TURN RIGH AND PROCEED TO RANK.	T INTO DAHLJA ROAD TO STATION
12.17	FROM TONGAAT TAXI RANK ON MARKET LANE TURN INTO R102 M/ INTOM41 SOUTH ONTO N2 WEST INTO N3 ONTO M13 JS MRWICK H RAMP RIGHT INTO OLD MAIN ROAD INTO ANDERSON STREET TO F ALONG THE SAME ROUTE.	IIGHWAY TAKE OLD MAIN ROAD OFF-
12.18	FROM TONGAAT TAXI RANK ON MARKET LANE TURN RIGHT TO RIUVINCENT DICKSON STREET, TURN LEFT INTO WICK STREET, LEFT PROCEED TO THE TAXI RANK ON IRELAND STREET AND FROM VEI ALONG THE SAME ROUTE.	INTO IRELAND STREET AND
12.19	MANDINI TO STANGER FROM MANDINI TAXI RANK MAKE USE OF OUTWARD ROUTES AS D AT AN INTERSECTION OF R102 AND BLYTHEDALE BEACH IN STAN STREET AND RIGHT AGAIN JOINING BALCOMB STREET THEN LEFT RETURN USING THE SAME ROUTE	GER TURN RIGHT INTO LINK

		transport Department: Transport Province of KwaZulu-Natal			GAZETTE LGKZNG19-2018- AUG REGION: ALL
1)	Application N	Number: APP0102221	2)	Gazette Number: LGk	(ZNG19-2018-AUG
3)	Applicant: M ID NO. 45011 Association:		4)	Applicant Address: P.O BOX 14193 MADADENI 2951	
5)	Existing Lice ID NO. NOT A	ence Holder: NOT APPLICABLE APPLICABLE	6)	Existing Licence Hole NOT APPLICABLE	der Address:
7)	Type of appli	ication: NEW OPERATING LICENCE	8)	Operating Licence Nu	umber: 251069
9)	Vehicle Type		10)	1 X 13 (SEATED) + 0 ((STANDING)
11)	Region: AMA	JUBA			
12.1	FROM NE	WCASTLE TO VEREENIGING			
12.2	FROM NEWCASTLE TAXI RANK EXIT WITH VOLKTREKKER STREET AND TURN LEFT TO 34 KIRKLAND STREET AND TURN LEFT TO 31 ALLEN STREET AND TURN LEFT TO ROAD R34 TURN RIGHT TO R103 AND TURN LEFT TO R51 AND TURN RIGHT TO ROAD N3 AND TURN LEFT R54 TO VEREENIGING ENTER THE GENGHERTZOG STREET TURN RIGHT WITH STADICITY AND TURN LEFT TO UNION STREET AND TURN LEFT TO BEACON FIELD ENTER TO APPROVED VEREENIGING TAXI RANK AND RETURN USING THE SAME ROUTE.				
	2 NEWCASTLE TO DUNDEE. FROM NEWCASTLE APPROVED TAXI RANK PROCEED ACROSS TERMINUS STREET, ENTER VOORTREKKER STREET TURN LEFT TO KIRKLAND STREET, TURN RIGHT ENTER ALLEN STREET, PROCEED TURN LEFT TO N11 PROCEED STRAIGHT TURN LEFT TO R621 VIA NDH ENTER PROCEED STRAIGHT VIA HUTTERNSPRUT TURN LEFT TO DUNDEE ENTER LANDMAN STREET TURN LEFT ENTER DUNDEE APPROVED TAXI RANK RETURN WITH SAME ROUTE TO NEWCASTLE.				
12.3					
12.4					
12.5	IMPONDC)/BAHLOKAZI.			
	FROM NEWCASTLE APPROVED TAXI RANK, TURN RIGHT AT TERMINUS STREET, TURN LEFT AT GURTHERLAND STREET, TURN RIGHT AT SCOTTS STREET, VIA PICK N PAY SHOPPING CENTRE, PROCEED STRAIGHT VIA CAPRICORNA HOTEL, ENTER BOUNDARY STREET AT LENOXTON TOWNSHIP, PROCEED VIA CALTEX GARAGE (PETROL), VIA RICHVIEW CIVIC HALL, VIA BABS SCRAP YARD, VIA NCANDU COMBINED SCHOOL, TURN LEFT AT CHEMSFORD ROAD, VIA FARMERS ASSOCIATION AUCTION SALE, TURN RIGHT TO ROAD D502 TO EKUSENI YOUTH DEVELOPMENT CENTRE, ENTER CHEMPSFORD ROAD, PROCEED STRAIGHT. AT CHEMPSFORD DAM, TURN RIGHT INTO ROAD R621 TO BAHLOKAZI HIGH SCHOOL. RETURN WITH THE SAME ROAD R621 FROM HAIGH SCHOOL VIA CHEMSFORD WATER WORKS. RETURN WITH THE SAME ROUTE FROM GIJIMA SCHOOL R621, TURN RIGHT AT CHELMSFORD DAM. RETURN WITH THE SAME ROUTE TO NEWCASTLE APPROVED TAXI RANK.				

	transport Department: Transport Province of KwaZulu-Natal	GAZETTE LGKZNG19-2018- AUG REGION: ALL
12.6	NEWCASTLE TO NORMANDIEN. FROM NEWCASTLE TAXI RANK EXIT WITH TERMINUS STREET TU TURN RIGHT WITH SCOTT STREET TO LENNOXTON WITH ROAD P	
12.7	RETURNING USING SAME ROUTE. NEWCASTLE TO ESTCOURT. FROM NEWCASTLE APPROVED TAXI RANK, TURN RIGHT AT VOO STREET, TURN RIGHT ENTER ALLEN STREET, TURN RIGHT TO N1 TURN TO PETERS ROAD, TURN RIGHT TO COLENSE ROAD, TURN ROAD, TURN RIGHT TO HARDING STREET ENTER APPROVED EST THE SAME ROUTE TO NEWCASTLE.	1, TURN LEFT TO HELPMEKKAR, LEFT TO R103, ENTER ALEXANDRA
12.8	NEWCASTLE TO PITERMARITZBURG. FROM NEWCASTLE APPROVED TAXI RANK PROCEED ACROSS TE VOORTREKKER STREET, TURN LEFT TO KIRKLAND STREET, TURN TURN LEFT TO N11, TURN LEFT TO HELPMEKKAR ROAD, TURN RI INDUSTRIAL, TURN RIGHT TO COLENSO ROAD, TURN RIGHT TON TURN LEFT TO EAST STREET ENTER PIETERMARITZBURG APPRO SAME ROUTE TO NEWCASTLE.	N RIGHT ENTER ALLEN STREET, GHT TO PETERS ROAD THROUGH 3, TURN LEFT TO CHURCH STREET,
12.9	NEWCASTLE TO DURBAN. FROM NEWCASTLE APPROVED TAXI RANK, PROCEED ACROSS T VOORTREKKER STREET, TURN LEFT INTO KIRKLAND STREET, TU PROCEED STRAIGHT, TURN RIGHT TO N11, TURN LEFT TO HELPM ROAD, TURN RIGHT TO COLENSO ROAD, TURN LEFT TO R103, TU STREET, TURN LEFT TO ALBERT ROAD, TURN RIGHT TO MNGENI TAXI RANK CORNER OF UMNGENI ROAD AND OSBORN ROAD. RE NEWCASTLE.	IRN RIGHT ENTER ALLEN STREET MEKKAR, TURN RIGHT TO PETERS RN LEFT TO N3, TURN LEFT TO ALICE ROAD ENTER APPROVED DURBAN
12.10	MADADENI TO SECTION 6 IN NEWCASTLE TO NONGOMA. FROM MADADENI SECTION 6 PROCEED STRAIGHT TO CAVAN FAF INTERSECTION ENTER P483 ROAD, VIA OSIZWENI TO UTRECHT, T INTERSECTION ENTER R34 ROAD PROCEED STRAIGHT VIA NHLAZ BLOOD RIVER ENTER R33 AND R34 TO VRYHEID PROCEED STRAIG REACHING VRYHEID ON REACHING R34 ROAD PROCEED STRAIG ENTER R69 ROAD LOUWSBURG, PROCEED STRAIGHT VIA DRIEFO RIGHT ENTER R618 ROAD VIA NGOME FOREST, VIA BENEDICT HO PROCEED STRAIGHT ENTER NONGOMA TAXI RANK, RETURN SAN AND NEWCASTLE.	FURN RIGHT AT UTRECHT ROAD ZADELO SCHOOL, TURN LEFT AT GHT AT CROSS ROADS BEFORE HT VIA BHEKUZULU TOWNSHIP ONTEIN, VIA CORONATION, TURN OSPITAL TO NONGOMA TOWN
12.11	FROM APPROVES TAXI RANK IN NEWCASTLE PROCEED STRAIGH VOORTREKKER STREET, TURN LEFT AT KIRKLAND STREET, TURN STRAIGHT, VIA ARBOR PARK SUBURB, TURN LEFT ENTER N11 RC ROAD VIA OSIZWENI ROAD TO UTRECHT, TURN RIGHT AT UTREC ROAD. PROCEED STRAIGHT AT BLOOD RIVER CROSSROAD PROC ROAD TO NQUTHU APPROVED TAXI RANK DESTINATION, RETURN	N RIGHT AT ALLEN STREET PROCEED DAD THEN TURN RIGHT INTO P483 HT ROAD INTERSECTION ENTER R34 CEED ACROSS R33 ROAD ENTER P54
12.12	FROM APPROVED TAXI RANK IN NEWCASTLE PROCEED STRAIGH VOORTREKKER STREET, TURN LEFT AT KIRKLAND STREET, TURN STRAIGHT, VIA ARBOR PARK SUBURB. TURN LEFT ENTER N11 RC VIA OSIZWENI TO UTRECHT, TURN RIGHT AT UTRECHT ROAD INT PROCEED STRAIGHT AT BLOOD RIVER PROCEED STRAIGHT ACR NQUTHU, TURN LEFT AT KWAGRACE SHOPPING CENTRE PROCEI MONDLO. TURN LEFT TO MONDLO TAXI RANK. RETURN SAME RO	N RIGHT AT ALLEN STREET PROCEED DAD, TURN RIGHT INTO P483 ROAD ERSECTION ENTER ROAD R34 ROAD. OSS R33 ROAD ENTER P54 ROAD TO ED STRAIGHT ON THAT ROAD ENTER
12.13	FROM NEWCASTLE TAXI RANK AND FROM MADADENI SECTION 6 RANK IN NEWCASTLE PROCEED STRAIGHT ACROSS TERMINUS S STREET, TURN LEFT AT KIRKLAND STREET, TURN RIGHT AT ALLA STRAIGHT VIA ARBOR PARK SUBURBS, TURN LEFT ENTER N11 RC RIGHT INTO P483 PROCEED STRAIGHT TURN LEFT AT CAVERN RC RETURN THE SAME ROAD TO CAVERN ROBOT, TURN LEFT AT RO OSIZWENI TO UTRECHT, TURN RIGHT AT UTRECHT ROAD INTERS	STREET, INTO VOORTREKKER IN STREET (MAIN STREET) PROCEED OAD PROCEED STRAIGHT, TURN OBOT TO (PICK UP POINT) SECTION 6 OBOT, ENTER P483 ROAD, VIA

		transport Department:		GAZETTE
	ALLE SAME	Transport Province of KwaZulu-Natal		AUG REGION: ALL
12.14	NEWCAS	TLE TO FRANKFORT		REGION: ALL
	STREET A	AND TURN LEFT TO 31 ALLEN N LEFT TO R34 ENTER WITH E DI STREET ENTER INTO APPR	ITH VOORTREKKER STREET AND STREET AND TURN LEFT TO ROAL BACK STREET FRANKFORT WITH F OVED TAXI RANK IN FRANKFORT /	D R34 TURN RIGHT TO R103 RIGHT AND TURN RIGHT
12.15	NEWCAS LEFT TO 3 KERK STF	31 ALLEN STREET AND TURN	LKTREKKER STREET TURN LEFT 1 LEFT TO VREDE AND TURN RIGHT CILLERS STREET TO APPROVED \	TO R543 TURN LEFT WITH
12.16	TO31 ALL	EN STREET AND TURN LEFT	DLTREKKER STREET TURN LEFT T TO ROAD R34 TO MEMEL TURN RIG NK AND RETURN USING THE SAM	GHT WITH EELIFEES STREET
12.17	FROM NE	WCASTLE TO WITBANK		
	STREET A AMESFOO R39 TO M R545 CHL PROVINC	AND TURN LEFT INTO 31 ALLE DRT N11 ENTER WITH SCHEO ARGEZON ENTER WITH R39 T IRCH STREET TURN RIGHT W IAL ROAD TO WITBANK ENTE	ITH VOLTREKKER STREET AND TU IN STREET ENTER VOLKRUST WIT ING STREET TURN LEFT TO SYBR, FURN RIGHT TO R17 TURN LEFT TO YITH CLER STREET TURN LEFT WIT R WITH PROVINCIAL STREET TURN TIN WITBANK TO APPROVED WITB.	H LAINGSNEK STREET TO AND VAN NIE KERK STREET D R39 TO BETHAL ENTER WITH I'H R545 TURN LEFT TO N RIGHT TO VOLKTREKER
12.18	TURN LEF INTO ALLI TO CHARI DE KOCK R543 ENT	T INTO ALLEN STREET PROC EN STREET PROCEED STRAIG LESTOWN ENTER LANGS NEL STREET INTO R543, PROCEE ER VAN REBECK STREET AT T THROUGH WAKKERSTROOI	TERMINUS STREET, TURN RIGHT CEED STRAIGHT. TURN LEFT AT KII GHT, TURN LEFT NEAR RTI OFFICE STREET AT VOLKRUST PROCEEL D STRAIGHT TO VUKUZAKHE TOW WAKKERSTROOM, TURN LEFT AT M ENTER R54 PROCEED STRAIGHT	RKLAND STREET, TURN LEFT E ROAD PROCEED STRAIGHT O STRAIGHT, TURN RIGHT AT /N SHIP PROCEED ALONG KRUGER STREET PROCEED
12.19	NEWCAS	TLE TO PIET RETIET.		
	STREET A VOLKRUS AMABOLA END STRE	AND TURN LEFT TO 31 ALLEN ST WITH LAINGSNEK STREET A ENTER WITH R543 TO PIET F EET AND TURN LEFT WITH BF	ITH VOLKTREKKER STREET AND T STREET AND TURN LEFT VOLKRU AND TURN RIGHT TO ROAD R543 T RETIEF ENTER WITH KRUGER STR AND STREET AND TURN LEFT WIT AND RETURN USING THE SAME R	ST ROAD N11 ROAD TO TO WAKKERSTROOM TO EET AND TURN WITH WEST TH MARK STREET ENTER INTO
12.20	STREET A AMEEFOO R39 TO M LEFT N17 TURN LEF	AND TURN LEFT TO 31 ALLEN DRT N11 ENTER WITH SCHEP ARGEZON ENTER WITH R39 T ERMELO ROAD ENTER TO BI	ITH VOLTREKKER STREET AND TU STREET ENTER TO VOLKRUST WI ING STREET, TURN LEFT TO SYBR FURN RIGHT TO R17, TURN RIGHT ETHAL SCHWEPING STREET, TURN STREET TO APPROVED TAXI RAN	TH LAINGSNEK TO ANDS VAN NIE KERK STREET TO R39 TO BETHAL TURN N LEFT TO CHURCH STREET
12.21	FROM NE	WCASTLE TO ERMELO.		
	STREET A ENTER TO WITH KIR	AND TURN LEFT TO 31 ALLEN D VOLKRUST WITH LAINGSNE K STREET AND TURN RIGHT	ITH VOLKTREKKER STREET AND T STREET AND TURN LEFT TO JOIN K STREET AREMESFORT ENTER V TO JOUBERT STREET AND TURN L PPROVED ERMELO TAXI RANK AND	N11 ROAD TO VOLKRUST WITH N11 ROAD TO ERMELO EFT TO ENNIS STREET AND
12.22	AND TURI WITH LAIN VOLKRUS	N LEFT TO 31 ALLEN STREET, NGNEK STREET, TURN LEFT 1	ITH VOLTREKER STREET, TURN LE , TURN LEFT TO N11 ROAD VOLKR TO SAREL CILLIERS STREET AND T IGHT WITH LOUWES STREET, TUP ROUTE.	UST ENTER TO VOLKRUST FURN RIGHT INTO APPROVED

	transport Department: Transport Province of KwaZulu-Natal	GAZETTE LGKZNG19-2018- AUG REGION: ALL
12.23	FROM NEWCASTLE TO SECUNDA FROM NEWCASTLE TAXI RANK EXIT WITH VOLTREK STREET AND STREET AND TURN LEFT TO 31 ALLEN STREET AND TURN LEFT TO ENTER TO VOLKRUST WITH LAINGSNEK STREET AND TURN LEFT RIGHT TO DANPIENAAR STREET ROAD R23 ENTER TO STANDERT RIGHT TO LOMBATH STREET AND TURN LEFT TO BOUMANN STRE R546 AND TURN RIGHT TO A LUTHULI STREET AND TURN LEFT TO APPROVED SECUNDA TAXI RANK WITH PAUL KRUGER STREET EX RETURNING THE SAME ROUTE.	O JOIN N11 ROAD TO VOLKRUST TO JOUBERT STREET AND TURN ON WITH BOTHA STREET AND TURN EET R50 AND TURN RIGHT TO ROAD O SEOKODIBENG ENTER TO
12.24	NEWCASTLE TO AMERSFOORT. FROM NEWCASTLE TAXI RANK EXIT WITH TERMINUS STREET TUR AND TURN LEFT TO 31 ALLEN STREET AND JOIN N11 ROAD TO VO LAINGSNEK STREET N11 AMERSFOORT ENTER WITH SCHEDING S AND RETURN.	LKRUST ENTER VOLKRUST WITH
12.25	NEWCASTLE TAXI RANK TO NEWCASTLE TOWNLANDS. FROM TAXI RANK INTO TERMINUS STREET TURN LEFT AT VOORT KIRKLAND STREET, TURN LEFT INTO ALLEN STREET, PROCEED S DRAKENSBURG DRIVE PROCEED STRAIGHT, VIA MONTE VISTA, TI TURN RIGHT INTO AMETHYST ROAD PROCEED STRAIGHT TURN R TURN LEFT INTO VICTORIA ROAD PROCEED STRAIGHT VIA AMAJL CENTRE, TURN RIGHT AT ROBOT INTO ALLEN STREET PICK AND D SAME ROUTE TO NEWCASTLE TAXI RANK.	TRAIGHT TURN RIGHT AT URN LEFT INTO AQUAMARINE DRIVE, RIGHT AT DRAKENSBURG DRIVE, JBA LODGE, CHECKERS SHOPPING
12.26	FROM NEWCASTLE TAXI RANK PROCEED STRAIGHT ACROSS TER KIRKLAND STREET TURN RIGHT AT ALLEN STREET (MAIN STREET PARK SUBURB TURN LEFT ENTER N11 ROAD, PROCEED STRAIGH OSIZWENI, UTRECHT TURN RIGHT AT UTRECHT ROAD INTERSECT STRAIGHT TURN LEFT AT BLOODRIVER ROAD INTERSECTION ENT STRAIGHT TO STILWATER BP GARAGE TURN RIGHT AT CROSS RC PROCEED ON R34 TO BHEKZULU TOWNSHIP ENTER R69 ROAD TO INTERSECTION ENTER R66 ROAD TO MAGUDU, TURN LEFT ENTEF ENTER PONGOLA TAXI RANK RETURN SAME ROUTE TO NEWCAST	T) PROCEED STRAIGHT TO ARBOR T TURN RIGHT INTO R483 TO TION ENTER R34 ROAD PROCEED TER R33 AND R34 PROCEED DAD BEFORE REACHING VRYHEID O LOUWSBURG TURN LEFT AT ROAD R N2 ROAD PROCEED STRAIGHT
12.27	FROM NEWCASTLE TAXI RANK ENTER TERMINUS STREET, TURN I TURN LEFT KIRKLAND STREET, TURN RIGHT INTO ALLEN STREET PARK SUBURB, TURN RIGHT INTO N11 ROAD PROCEED STRAIGHT R621 ROAD TO SKOBARIN SETTLEMENT PROCEED STRAIGHT TUF TOWN TURN LEFT TO DANNHAUSER APPROVED TAXI RANK, RETU NEWCASTLE.	PROCEED STRAIGHT TO ARBOR TO BALLENGICH TURN LEFT INTO RN RIGHT ENTER DANNHAUSER
12.28	NEWCASTLE TO UTRECHT. FROM NEWCASTLE TAXI RANK WITH VOORTREKKER STREET TUR AND TURN LEFT TO 31 ALLEN STREET AND TURN LEFT TO JOIN N ROAD AND TURN LEFT TO UTRECHT INTO APPROVED TAXI RANK SAME ROUTE.	11 ROAD TURN RIGHT TO UTRECHT
12.29	FROM NEWCASTLE TAXI RANK, PROCEED STRAIGHT ACROSS TEF VOORTREKKER STREET PROCEED STRAIGHT, TURN LEFT AT KIRI ALLEN STREET PROCEED STRAIGHT VIA ARBOR PARK SUBURB, T PROCEED STRAIGHT, TURN RIGHT INTO P483 VIA OSIZWENI TO U ROAD INTERSECTION ENTER R34 ROAD PROCEED STRAIGHT, TUI R33 ROAD AND R34 PROCEED STRAIGHT TO VRYHEID, TURN LEFT PROCEED STRAIGHT ENTER R33 ROAD TO PAULPIETERSBURG TU PROCEED STRAIGHT ENTER PAULPIETERSBURG TAXI RANK. RET	KLAND STREET, TURN RIGHT AT TURN LEFT ENTER N11 ROAD TRECHT, TURN RIGHT AT UTRECHT RN LEFT AT BLOOD RIVER ENTER T AT STILWATER BP GARAGE JRN RIGHT AT KRUGER STREET
12.30	FROM NEWCASTLE TAXI RANK, PROCEED STRAIGHT ACROSS TEF VOORTREKKER STREET PROCEED STRAIGHT, TURN LEFT AT KIRI ALLEN STREET PROCEED STRAIGHT VIA ARBOR PARK SUBURB, T PROCEED STRAIGHT, TURN RIGHT INTO P483 VIA OSIZWENI TO U ROAD INTERSECTION ENTER R34 ROAD PROCEED STRAIGHT, TUI R33 ROAD AND R34 PROCEED STRAIGHT TO VRYHEID, TURN LEFT PROCEED STRAIGHT ENTER R33 ROAD TO PAULPIETERSBURG TU PROCEED STRAIGHT ENTER PAULPIETERSBURG TAXI RANK. RET	KLAND STREET, TURN RIGHT AT TURN LEFT ENTER N11 ROAD TRECHT, TURN RIGHT AT UTRECHT RN LEFT AT BLOOD RIVER ENTER T AT STILWATER BP GARAGE JRN RIGHT AT KRUGER STREET

	transport Department: Transport Province of KwaZulu-Natal	GAZETTE LGKZNG19-2018- AUG REGION: ALL
12.31	FROM NEWCASTLE TAXI RANK EXIT WITH VOLKTREKER STREET TURN I STREET AND TURN LEFT 31 ALLEN STREET AND TURN TO JOIN ROAD N VOLKRUST WITH LAINGSNEK STREET AND TURN LEFT TO JOUBERT AND DANPIENAAR STREET ROAD R23ENTER STANDERTON WITH BOTHA STF STREET ENTER TO APPROVED STRANDERTON TAXI RANK EXIT WITH AN AND RETURN USING THE SAME ROUTE.	11 TO VOLKRUST TO ENTER D TURN RIGHT TO REET TURN RIGHT TO VRY
12.32	NEWCASTLE TO WITBANK.	
	FROM NEWCASTLE TAXI RANK EXIT WITH VOLTREKKER STREET AND TO STREET AND TURN LEFT INTO 31 ALLENSTREET ENTER VOLKRUST WIT AMESFOORT N11 ENTER WITH SCHEOING STREET TURN LEFT TO SYBR R39 TO MARGEZON ENTER WITH R39 TURN RIGHT TO R17 TURN LEFT T R545.	H LAINGSNEK STREET TO RAND VAN NIE KERK STREET
12.33	FROM MADADENI CHECKERS LEFT TO BEER WHOLESALE, TURN RIGHT SECTION 2 TURN RIGHT TO MAJUBA COLLEGE PASS MAGISTRATE OFFI AT INGAGANE RIVER PROCEED TO MATUKUZA ROBOT PROCEED STRAI KARBOCHEM, TURN LEFT ENTER ROAD N11 AND TURN RIGHT INTO ALL LEFT R34 RIGHT R103 RIGHT N3 RIGHT M2 NORTH LEFT TO RAILWAY ST AND RETURN.	CE PROCEED TO TURN RIGHT IGHT TO RAILWAY STATION EN STREET TO NEWCASTLE
12.34	MADADENI TO NEWCASTLE.	
	FROM KWAHOFINA ECANAN SECTION NEW SETTLEMENT HOUSING AND STRAIGHT ON ROAD BETWEEN SECTION 3 AND RIVERSIDE HOUSING AT STRAIGHT VIA METHODIST CHURCH VIA SECTION 1 CLINIC AND TAXI RA RANK PROCEED STRAIGHT, TURN LEFT AT KWAMAVUSO CORNER HOU LEFT AT LUTHERAN CHURCH PROCEED STRAIGHT, TURN RIGHT EMBON GARAGE, VIA AMAJUBA DISTRICT OFFICE IKHWEZI SECTION AND VIA SA ROBOT, TURN RIGHT TO INGAGANE INTERSECTION, TURN RIGHT AT TH INGAGANE RIVER VIA RAILWAY STATION MATUKUSA NEW TOWNSHIP A (MATUKUSA) ROBOT PROCEED STRAIGHT VIA RAILWAY STATION KARBO ROAD N11 AND TURN RIGHT INTO ALLEN STREET TO NEWCASTLE, VIA A PROCEED ON ALLEN STREET ENTER NEWCASTLE, TURN LEFT AT KIRKI VOORTREKKER STREET PROCEED STRAIGHT ACROSS TERMINUS STRE THE SAME ROUTE TO MADADENI TOWNSHIP.	T FOUR WAY STOP PROCEED ANK, TURN RIGHT AT SECTION 1 USE PROCEED STRAIGHT, TURN NGOLWENI CHURCH, VIA BP APS STATION MADADENI AT IE ROBOT CROSSING T KEYWAY MOTORS OCHEM, TURN LEFT ENTER ARBOR PARK TOWN HOUSES, LAND STREET, TURN RIGHT AT
	OR TURN RIGHT AT KEYWAY MOTORS ROBOT INTO ALBERT WESSELS ROA NEWCASTLE TEXTILE INDUSTRIES AND HEAVY ENGINEERING INDUSTR ENGINE GARAGE. VIA FOUR WAY STOP PROCEED STRAIGHT, TURN RIG TESTING STATION, TURN RIGHT ENTER HARDWICK STREET, TURN LEFT HARDING STREET PROCEED STRAIGHT, TURN RIGHT AT BP GARAGE AN INTO ALLEN STREET PROCEED STRAIGHT, TURN LEFT AT KIRKLAND ST VOORTREKKER STREET PROCEED STRAIGHT ACROSS TERMINUS STRE APPROVED TAXI RANK. RETURN WITH SAME ROUTE TO MADADENI TOW	Y. PROCEED STRAIGHT VIA GHT AT ROBOT VIA KARDBRO T AT KINGS HOTEL INTO ND BRAD LOWS FURNISHERS, REET, TURN RIGHT INTO EET ENTER NEWCASTLE
12.35	FROM MADADENI LIBRARY AND COMMUNITY HALL, TURN LEFT INTO BE AT ROBOT, AND PROCEED TO AMAJUBA COLLEGE, MAGISTRATE OFFIC LIBRARY, TURN RIGHT TO ROAD INTERSECTION BETWEEN SECTION 2 A KWASBALI TAVERN (BETWEEN 2 AND 3), TURN LEFT METHODIST CHURC CLINIC, KHUZANI SHOPPING CENTRE, PROCEED STRAIGHT TO BP GARA MUNICIPALITY OFFICE, IKHWEZI SECTION/POLICE STATION, TURN RIGH INGAGANE ROAD INTERSECTION. TURN RIGHT AT THE ROBOT CROSSIN MATUKUSA NEW TOWNSHIP AT KEYWAY MOTORS (MATUKUSA) ROBOT RAILWAY STATION KARBOCHEM. TURN LEFT ENTER ROAD N11 AND RIG NEWCASTLE INTO ARBOR PARK TOWN HOUSES, PROCEED ON ALLEN S TURN LEFT AT KIRKLAND STREET, TURN RIGHT AT VOORTREKKER STR TERMINUS STREET ENTER APPROVED NEWCASTLE TAXI RANK. RETUR MADADENI TOWNSHIP	E. OR FROM MADADENI AND 3, TURN LEFT TO CH, PROCEED TO SECTION 1 AGE, AMAJUBA DISTRICT IT AT ROBOT, TURN RIGHT TO NG INGAGANE RIVER TO PROCEED STRAIGHT TO GHT INTO ALLEN STREET TO STREET ENTER NEWCASTLE. EET PROCEED ACROSS



Transport Province of KwaZulu-Natal



REGION: ALL

12.36 FROM MADADENI HIGH SCHOOL, TURN RIGHT AT EMATSHENI AMHLOPHE TO ENYOKENI SECTION 3. TURN LEFT VODACOM CONTAINERS TO BHEKUKUPHIWA RESTAURANT, LEFT AT EHASHINI STOP TO ST JOHN CHURCH, TURN RIGHT TOWARDS SHOPRITE CENTRE, RIGHT AT CLINIC NO.7, TO KWASBALI TAVERN, TURN LEFT AT METHODIST CHURCH, TO CLINIC NO.1 AT SECTION 1 TO SECTION1, TURN LEFT AT BP GARAGE, TO AMAJUBA MUNICIPALITY OFFICE, INTO IKHWEZI SECTION, TO MADADENI POLICE STATION, TURN RIGHT AT ROBOT, RIGHT AT INGAGANE INTERSECTION ROBOT, ENTER ROAD 0483 FROM UTRECHT, OSIZWENI TO NEWCASTLE, TURN RIGHT AT KEYWAY MOTORS TO EMABHODI, PROTECTION SERVICE TURN ENTER RIGHT ALLEN STREET AT KEYWAY MOTORS PROCEED STRAIGHT, INTO RAILWAY STATION, KARBOCHEM OFF-RAMP TURN LEFT ENTER N11, TURN RIGHT AT ALLEN STREET TO NEWCASTLE, PROCEED ON ALLEN STREET, TURN LEFT AT KIRKLAND STREET, TURN RIGHT AT VOORTREKKER STREET, PROCEED ACROSS TERMINUS STREET ENTER APPROVED NEWCASTLE TAXI RANK. RETURN WITH SAME ROUTE TO MADADENI TOWNSHIP ALTERNATE: ROUTE STARTING POINT SAME AS ABOVE BUT AT KEYWAY MOTORS PROCEED STRAIGHT, TO RAILWAY STATION, TO KARBOCHEM OFF-RAMP, TURN LEFT ENTER N11, TURN RIGHT AT ALLEN STREET TO NEWCASTLE, PROCEED STRAIGHT INTO ARBOR PARK SUBURBS PROCEED ALONG TERMINUS STREET ENTER NEWCASTLE APPROVED TAXI RANK. RETURN SAME ROUTE TO MADADENI TOWNSHIP FROM ZENZELE SHOPPING CENTRE, TURN RIGHT AT MADADENI HOSPITAL, TURN LEFT AT THOKOZA SHOPPING CENTRE, TURN RIGHT AT SCHOOL FOR DEAF, TURN LEFT CLINIC NO.5, SECTION5, VIA 12.37 NTOBEKO L. P. SCHOOL, TURN LEFT OR RIGHT AMAJUBA COLLEGE, VIA MAGISTRATE OFFICE, VIA POLICE STATION, TURN RIGHT TO INGAGANE INTERSECTION, TURN RIGHT AT THE ROBOT CROSSING INGAGANE RIVER, VIA MATUKUSA NEW TOWNSHIP. AT KEWAY MOTORS (MATUKUSA) ROBOT TURN RIGHT AT INTERSECTION BETWEEN 5 AND 2 TOWARDS BEER WHOLESALE. TURN LEFT AT ROBOT. PROCEED. TURN LEFT AT CLINIC 3 SECTION 3 VIA KWASIBALI TAVERN, TURN LEFT AT METHODIST, VIA SECTION I, VIA AMAJUBA DISTRICT OFFICE, VIA KHUZANI SHOPPING CENTER, LEFT AT BP GARAGE, VIA MAGISTRATE VIA AMAJUBA DISTRICT, VIA IKHWEZI SECTION, TURN RIGHT AT MADADENI POLICE STATION ROBOT, PROCEED STRAIGHT TURN RIGHT INTO P483 ROAD TO MATUKUSA NEW SETTLEMENT (PICK AND DROP) PROCEED STRAIGHT, TURN AT KEWAY MOTORS INTO ASIPHEPHE ROAD PROCEED STRAIGHT ENTER ALBERT WESSELS DRIVE TO NEWCASTLE TEXTILE INDUSTRIES OFFLOAD AND LOAD ALL AROUND TEXTILE INDUSTRIES OR RETURN WITH SAME ROUTE TO MADADENI APPROVED TAXI RANK. PROCEED TURN LEFT AT CLINIC 3 SECTION 3 VIA KWASBALI TAVERN, LEFT AT METHODIST, VIA SECTION 1, VIA AMAJUBA DISTRICT OFFICE, VIA KHUZANI SHOPPING CENTER, LEFT AT BP GARAGE VIA MAGISTRATES OFFICE VIA AMAJUBA DISTRICT VIA IKHWEZI SECTION, RIGHT AT MADADENI POLICE STATION ROBOT, PROCEED TO NEWCASTLE OR RETURN WITH SAME ROUTE TO APPROVED CHECKERS TAXI RANK. 12.38 FROM BREWERY (SORGHUM BEER) TOWN MILES TAVERN (KWAMSIMANGO), TURN LEFT AT BREWERY, VIA ITHALA INDUSTRIAL SITE AT SECTION 6, TURN RIGHT ACROSS ROAD MOYOMUHLE TAXI RANK, TURN RIGHT AT KWADLAMINI CORNER HOUSE BETWEEN HOSPITAL AND SECTION 6, PROCEED STRAIGHT, TURN LEFT ZENZELE SHOPPING CENTER AT SECTION 5, PROCEED BETWEEN SECTION5 AND MADADENI HOSPITAL. TURN RIGHT AT ROAD INTERSECTION SHORT HOMES. VIA CRIPPLE CENTRE VIA EDUCATION (OFFICE CIRCUIT OFFICE) ROAD BETWEEN SECTION 5 OPENING VELD, VIA AMAJUBA TECHNOLOGY CENTRE, LEFT ENTER ROAD FROM OLD KZT DEPOT, BEER WHOLESALER, VIA AMAJUBA COLLEGE, VIA MAGISTRATE OFFICE PROCEED STRAIGHT TO INGAGANE RIVER, VIA MATUKUSA NEW TOWNSHIP. AT KEWAY MOTORS (MATUKUSA) ROBOT PROCEED STRAIGHT VIA RAILWAY STATION, KARBOCHEM, TURN LEFT ENTER ROAD N11 AND RETURN RIGHT INTO ALLEN STREET TO NEWCASTLE, VIA ARBOR PARK TOWN HOUSES, PROCEED ON ALLEN STREET ENTER NEWCASTLE, TURN LEFT AT KIRKLAND STREET, TURN RIGHT AT VOORTREKKER STREET, PROCEED ACROSS TERMINUS ENTER APPROVED NEWCASTLE TAXI RANK. RETURN WITH SAME ROUTE TO MADADENI TOWNSHIP. 12.39 FROM N SECTION TAXI RANK KWANYEMBE, TURN RIGHT ENTER P SECTION ENTER ROAD FROM P1 STOP, VIA POST BOX, TURN LEFT AT STAFFORD CLINIC OR RIGHT. TURN RIGHT ENTER M SECTION. TURN RIGHT AT ROAD INTERSECTION VIA DEDANGIFUNDE HIGH SCHOOL, TURN LEFT MUZIKAYISE JUNIOR PRIMARY, TURN RIGHT ENTER L SECTION STRAIGHT TURN LEFT ON ROAD BETWEEN SECTION 7 AND SECTION 6 TO MADADENI BREWERY VIA VIRGINIA SUPERMARKET, VIA MADADENI LIGHT INDUSTRIES, VIA BINDA HARDWARE MOYOMUHLE TAXI RANK AND COMMUNITY CENTRE. AT ROBOT TURN RIGHT ENTER MAIN ROAD P483 FROM NEWCASTLE TO OSIZWENI, BUFFALO FLATS AND UTRECHT TO NEWCASTLE AT INGAGANE ROBOT CROSS-OVER INGAGANE RIVER TURN LEFT AT KEYWAY MOTORS ROBOT INTO ASIPHEPHE ROAD ENTER ALBERT WESSELS ROAD. VIA LIGHT AND TEXTILE INDUSTRIES EMABHODINI TO NEWCASTLE VIA PROTECTION SERVICE TURN RIGHT ALLEN STREET PROCEED TURN LEFT AT KIRKLAND STREET, TURN RIGHT AT VOORTREKKER STREET PROCEED ACROSS TERMINUS STREET, ENTER APPROVED NEWCASTLE TAXI RANK. RETURN WITH SAME ROUTE TO MADADAENI TOWNSHIP.

		transport Department: Transport Province of KwaZulu-Natal		GAZETTE LGKZNG19-2018- AUG REGION: ALL
12.40	TURN LE HOSPITA AMAJUBA MAGISTF ROBOT F ASIPHEP AND LIGH ALTERNA FROM EC TURN RIC AT HOUS MADADE CIRCUIT COLLEGE STATION PROCEE STRAIGH ACROSS	FT RASTA PAZZA SHOP, STRA L, TURN RIGHT AT INTERSEC A TECHNOLOGY CENTRE, TUR ATES OFFICES AND MADADE COAD 483, VIA MATUKUSA NEV HE ROAD, PROCEED STRAIG IT INDUSTRIES. ATIVE ROUTE GESINI SECTION 7 R VIA KHUL GHT AT MCEBOWOLWAZI PRII E L597, TURN RIGHT AT MAZU NI HOSPITAL, TURN RIGHT AT OFFICE, VIA AMAJUBA TECHN E, VIA MAGISTRATES OFFICE , TURN RIGHT AT ASIPHEPHE D STRAIGHT, VIA PROTECTIO T, TURN LEFT AT KIRKLAND S	USE RIGHT, ENTER ROAD BETWEEN AIGHT, VIA ZENZELE SHOPPING COMP TION, VIA CRIPPLE CENTRE AND VIA (RN LEFT ENTER SECTION 2, VIA AMAJ NI POLICE SERVICE, TURN LEFT AT IN V SETTLEMENT, AT AMATUKUSA ROB HT ENTER ALBERT WESSELS ROAD, V AKAHLE CRÈCHE, VIA MCEBOWOLWA MARY SCHOOL, TURN LEFT AT L POS JLU HIGH SCHOOL, TURN LEFT AT L POS JLU HIGH SCHOOL, TURN LEFT AT L POS ILU HIGH SCHOOL, TURN LEFT AT ZE ROAD INTERSECTION, VIA CRIPPLE (IOLOGY, TURN LEFT, ENTER SECTION AND SAPS STATION, PROCEED STRAI ROAD, ENTER ALBERT WESSELS RO N SERVICES, TURN RIGHT, ENTER AL STREET, TURN RIGHT AT VOORTREKK EWCASTLE APPROVED TAXI RANK AN	PLEX, VIA MADADENI CIRCUIT OFFICE, VIA UBA COLLEGE, VIA NGAGANE INTERSECTION 80T, TURN RIGHT INTO /IA EMABHODINI TEXTILE AZI PRIMARY SCHOOL, T OFFICE BOX, TURN LEFT NZELE SUPERMARKET, VIA CENTRE, VIA EDUCATION N 2 ROAD, VIA AMAJUBA IGHT, VIA IKHWEZI AD, VIA AMABHODINI LEN STREET, PROCEED KER STREET, PROCEED
12.41	STORE, 1 REST ON MKHULU GO STRA AT EKHA RIGHT AT INDUSTR COMMUN UTRECH RETURN RAMP, TI ARBOR F	TURN RIGHT STRAIGHT, ACRO THE RIGHT, ENTER P 1 SECT KHULU STORE, TURN RIGHT / IGHT VIA EKUPHAKAMENI ST MDUZE LIQUOR STORE L SEC MADADENI BREWERY VIA VI IES, VIA BINDA BUILDING MA IITY CENTRE. AT ROBOT TUR ITY CENTRE. AT ROBOT TUR T- STRAIGHT ACROSS INGAG, RIGHT TO ALBERT WESSELS JRN LEFT ENTER N11 ABOUT PARK STRAIGHT INTO TOWN (VEL ROAD, VIA SIZAMOKUHLE PRIMAF DSS THE THEKU RIVER/BUTHELEZI SH ION (MTN ARIAL) BUHLEBOMSHADO S AT KUSAKUSA/SOMETHING XM SECTI ORE, TURN LEFT AT LOKOTHWAYO B CTION, VIA MADODA BUTCHERY AND C RGINIA SUPERMARKET, VIA MADADE FERIAL SUPPLY STORE, STRAIGHT MC N RIGHT ENTER MAIN ROAD FROM NE ANE RIVER ROBOT TO THE NEXT ROE DRIVE OR STRAIGHT, VIA RAILWAY S 1 KILOMETER DRIVE TURN RIGHT INT ALLEN STREET) TURN LEFT AT KIRKL PPROVED NEWCASTLE TAXI RANK.	IOP 1087, VIA HLONIPHANI SHOP, TURN LEFT AT ON, VIA EYAKHO COMPLEX RICK BLOCKS, TURN RIGHT CAFÉ ENTERPRISE, TURN NI LIGHT TEXTILE DYOMUHLE TAXI RANK VIA EWCASTLE TO OSIZWENI SOT VIA KEYWAY MOTORS, ITATION KARBOCHEM OFF- TO ALLEN STREET, VIA
12.42	FROM P1 THE COR VIA EYAK LOKOTHY PROCEE SECTION MOTORS TURN LE PROCEE VIA CIRC AMAJUBA ACROSS TURN RIC WESSELS ACROSS ENTER H HARDWIC PROCEE STREET,	NER PROCEED STRAIGHT, TU CHO SHOPPING COMPLEX PRI WAYO BRICK & TILE SUPPLY, D, STRAIGHT TURN RIGHT, AT 6, TURN LEFT PROCEED STR SPARES. PROCEED STRAIGH FT AT ZENZELE SHOPPING CI D STRAIGHT TURN RIGHT EN UIT OFFICE, VIA AMAJUBA TE A COLLEGE, VIA MAGISTRATE ROBOT, TURN RIGHT ON P48 GHT KEYWAY ROBOT ENTER S DRIVE, VIA EMABHODINI PR 4 WAY STOP TURN RIGHT AT ARDWICK STREET, TURN OR CK STREET PROCEED STRAIG D STRAIGHT, TURN LEFT. ALL	AIGHT TO KWAMAKHULUKHULU SUP JRN RIGHT ENGULUBENI OR KUSAKU OCEED STRAIGHT VIA EKHAMDUZE S TURN RIGHT AT EKHAMDUZELIQUOR INTERSECTION, ENTER ROAD BETW AIGHT, VIA AMAZULU HIGH SCHOOL, IT ON ROAD BETWEEN MADADENI HO ENTRE ENTER ROAD BETWEEN SECT FER ROAD SECTION 5 AND OPEN VEL CHNOLOGY CENTRE PROCEED STRA S OFFICE, VIA MADADENI POLICE STA 3 ROAD, TO NEWCASTLE, VIA MATUK ASIPHEPHE ROAD PROCEED STRAIGI OCEED STRAIGHT VIA ENGINE GARAG ROBOT INTO FARADAY STREET, VIA PROCEED STRAIGHT, VIA VLAM CRES SHT, TURN LEFT KINGS HOTEL ENTER EN STREET PROCEED STRAIGHT, TU ER STREET PROCEED STRAIGHT, TU IER STREET PROCEED STRAIGHT TEF IE ROUTE TO P1 SECTION7.	SA ENTER M-SECTION 7, TORE, TURN LEFT AT STORE ENTER L SECTION 'EEN SECTION 7 (L0 AND TURN LEFT AT EYETHU DSPITAL AND SECTION 6, ION 5 MADADENI HOSPITAL, D, VIA CRIPPLE CENTRE, JGHT TURN LEFT, VIA ATION PROCEED STRAIGHT USA NEW SETTLEMENT, HT ENTER ALBERT GE, PROCEED STRAIGHT KADBRO VEHICLE TESTING SCENT TURN RIGHT AT R HARDING STREET RN LEFT AT KIRKLAND



GAZETTE LGKZNG19-2018-

Transport Province of KwaZulu-Natal

AUG REGION: ALL

12.43 FROM KWABESTER (TURN OFF TO ISCOR), VIA HOSTEL, VIA EGESINI, RIGHT AT ROAD INTERSECTION, RIGHT AT ZENZELE T-JUNCTION (BETWEEN 4 AND 5), VIA WALL TO WALL SHOP, VIA SURGERY, VIA EZINCWADINI, VIA MAZIBUYE TESTING STATION, LEFT OF RIGHT VIA AMAJUBA COLLEGE, VIA MAGISTRATES OFFICE, VIA POLICE STATION, TURN RIGHT AT INGAGANE INTERSECTION AND ROBOT. AT KEYWAY MOORS PROCEED STRAIGHT VIA RAILWAY STATION, VIA KARBOCHEM, TURN LEFT OR ENTER N11 ROAD, TURN RIGHT AT ALLEN STREET, VIA ARBOR PARK, POLICE STATION/NEWCASTLE HIGH SCHOOL, TURN LEFT AT KIRKLAND STREET, TURN RIGHT AT VOORTREKKER STREET PROCEED ACROSS TERMINUS STREET ENTER APPROVED NEWCASTLE TAXI RANK. RETURN WITH SAME ROUTE TO MADADENI TOWNSHIP OR FROM BESTER STOP T-DISJUNCTION (ISCOR PTY LTD), TURN OFF. TURN LEFT AT EMATSHENI AMHLOPHE PROCEED STRAIGHT VIA OLD KZT DEPOT, VIA WORLD OF PRAISE CHURCH, TURN RIGHT AT T-JUNCTION, TURN LEFT AT ROBOT BEER WHOLESALE, ENTER ROAD BETWEEN SECTION 2 EAST AND SECTION 5 WEST, TURN RIGHT PROCEED ON ROAD, VIA SECTION 5, AMAJUBA COLLEGE, MAGISTRATES OFFICE AND POLICE STATION PROCEED TO INGAGANE T JUNCTION. TURN RIGHT TO INGAGANE INTERSECTION. AT KEWWAY MOTORS (MATUKUSA) ROBOT PROCEED STRAIGHT VIA RAILWAY STATION KARBOCHEM, TURN LEFT ENTER ROAD 11 AND TURN RIGHT INTO ALLEN STREET TO NEWCASTLE. VIA ARBOR PARK TOWN HOUSES, PROCEED ON ALLEN STREET ENTER NEWCASTLE, TURN LEFT AT KIRKLAND STREET, TURN RIGHT AT VOORTREKKER STREET PROCEED ACROSS TERMINUS STREET ENTER APPROVED NEWCASTLE TAXI RANK. RETURN WITH SAME ROUTE TO MADADENI TOWNSHIP. FROM KWAHOFINA CANAN SECTION NEW SETTLEMENT HOUSING AND THE RIVERSIDE PROCEED 12.44 STRAIGHT ON ROAD BETWEEN SECTION 3 AND RIVERSIDE HOUSING AT FOUR WAY STOP PROCEED STRAIGHT VIA METHODIST CHURCH VIA SECTION 1 CLINIC AND TAXI RANK, TURN RIGHT AT SECTION 1 RANK PROCEED STRAIGHT TURN LEFT AT KWAMAVUSO CORNER HOUSE PROCEED STRAIGHT TURN LEFT AT LUTHERAN CHURCH PROCEED STRAIGHT TURN RIGHT AT EMBONGOLWENI CHURCH.VIA BP GARAGE VIA AMAJUBA DISTRICT OFFICE IKHWEZI SECTION AND VIA SAPS STATION MADADENI AT ROBOT TURN RIGHT TO INGAGANE INTERSECTION, TURN RIGHT AT THE ROBOT CROSSING INGAGANE RIVER VIA MATUKUSA NEW TOWNSHIP AT KEYWAY MOTORS (MASTUKUSA) ROBOT PROCEED STRAIGHT VIA RAILWAY STATION KARBOCHEM, TURN LEFT ENTER ROAD N11 AND TURN RIGHT INTO ALLEN STREET TO NEWCASTLE, VIA ARBOR PARK TOWN HOUSES, PROCEED ON ALLEN STREET ENTER NEWCASTLE, TURN LEFT AT KIRKLAND STREET, TURN RIGHT AT VOORTREKKER STREET PROCEED STRAIGHT ACROSS TERMINUS STREET TAXI RANK RETURN WITH SAME ROUTE TO MADADENI TOWNSHIP.TURN RIGHT AT KEYWAY MOTORS ROBOT INTO ALBERT WESSWLS ROAD VIA EMABHODINI(NEWCASLE TEXTILE INDUSTRIES AND HEAVY ENGINEERING INDUSTRY), PROCEED STRAIGHT ENGEN GARAGE VIA FOUR WAY STOP PROCEED STRAIGHT, TURN RIGHT AT ROBOT VIA KARDBRO TESTING STATION, TURN RIGHT ENTER HARDWICK STREET, TURN LEFT AT KINGS HOTEL INTO HARDING STREET PROCEED STRAIGHT, TURN RIGHT AT BP GARAGE AND BRADROWS FURTHERS,INTO ALLEN STREET PROCEED STRAIGHT,TURN LEFT AT KIRKLANDS STREET,TURN RIGHT INTO VOORTRKKER STREET PROCEED STRAIGHT ACROSS TERMINUS STREET ENTER NEWCASTLE APPROVED TAXI RANK RETURN WITH SAME ROUTE TO MADADENI TOWNSHIP. 12.45 JOBSTOWN / EMASONDEZA ROUTE. FROM KWADANISA STOP JOBSTOWN, TURN RIGHT ON ROAD D1335, VIA ZUKA TRUST FARM, TURN LEFT JOBSTOWN SCHOOL AND ISIKHALISEZWE S. PRIMARY SCHOOL, PROCEED ACROSS THEKU RIVER, VIA MASKRAAL PROCEED STRAIGHT, ENTER SECTION MADADENI, TURN RIGHT AT ISCOR HOSTEL, VIA ISCOR HOSTEL (INGQAYI HOSTEL) PROCEED STRAIGHT TURN LEFT AT EMATSHENI AMHLOPHE, TURN RIGHT AT CORNER HOUSE KWAMDLALOSE PROCEED STRAIGHT TURN LEFT SHOPRITE CHECKERS ENTER CHECKERS APPROVED TAXI RANK OFF-LOAD AND RETURN WITH SAME ROUTE TO MASONDEZA. ALTERNAIVE ROUTE FROM KWAMDLALOSE CORNER HOUSE PROCEED STRAIGHT VIA CHECKERS SHOPPING CENTER, VIA SECTION 3 CLINIC, TURN RIGHT AT ROAD INTERSECTION PROCEED STRAIGHT VIA KWASIBALI TURN LEFT AT METHODIST CHURCH PROCEED STRAIGHT VIA SECTION 1 TAXI RANK VIA EKHUZANI, VIA EMBONGOLWENI, VIA BP GARAGE, VIA IKHWEZI SECTION, VIA MADADENI POLICE STATION AT THE ROBOT TURN LEFT PROCEED STRAIGHT ENTER MAGISTRATE AND WELFARE OFFICE PARKING AND LOAD / OFFLOAD. RETURN THE SAME ROUTE TO MADADENI CHECKERS.

		transport Department: Transport Province of KwaZulu-Natal		GAZETTE LGKZNG19-2018- AUG REGION: ALL
12.46	SIBHASH	A (KILBARCHAN).		
			N LEFT INTO TERMINUS STREET, TUR TREET, AND TURN RIGHT AT ALLEN ST	
	ALTERNA	TIVE.		
	STREET, ALLEN ST RETURN RETURN RETURN STRAIGH	TURN LEFT AT HOSPITAL V REET, PROCEED TURN RIG SAME ROUTE ACROSS N11 SAME ROUTE TURN LEFT IN SAME ROUTE TURN LEFT, A T INTO INGAGANE TOWNSH	N RIGHT AT TERMINUS STREET, TURN A PROVINCIAL HOSPITAL NEWCASTLE HT INTON11 LADYSMITH ROAD, TURN LEFT INTO KILBARCHEN VILLAGE, TU ITO INGAGANE ROAD, TURN LEFT TO H T BUTHELEZI STREET VIA OLD POWEH IIP TURN LEFT INTO INGAGANE CLUB I RN WITH SAME ROUTE TO MADADENI.	E PRISON TURN RIGHT INTO RIGHT TO INDIAN VILLAGE RN LEFT AT 4TH AVENUE KILBARCHEN GOLF CLUB RSTATION. PROCEED NTO 3RD AVENUE AT
	ALTERNA	TIVE.		
	VOORTRI SUTHERL HOSPITA LEFT ENT KARBOCH ENTER VI TO NEWC	EKKER STREET, TURN RIGH AND STREET VIA PICK N PA L STREET PROCEED STRAIU FER N11 TURN RIGHT INTO I HEM VIA KARBOCHEM PROO EZIBUHLE SETTLEMENT (KN	NK PROCEED ACROSS TERMINUS STR IT AT KIRKLAND STREET, PROCEED ST AY SHOPPING CENTER VIA TECHNIKON GHT TURN RIGHT ALLEN STREET VIA A P483 ROAD TO MADADENI, OSIZWENI A CEED STRAIGHT VIA ROY POINT CEME IOWN AS EMPONGPONGWENI) RETUR NK. ALTERNATIVE TO ROUTE 11TURN IZIBUHLE.	TRAIGHT TURN LEFT AT N SA. TURN LEFT AT ARBOR PARK SUBURB, TURN AND UTRECHT, TURN RIGHT TERY, PROCEED STRAIGHT N WITH THE SAME ROUTE
12.47			NG CENTRE TO ALL SECTIONS WITHIN TURN TO MADADENI SHOPRITE SHOP	
12.48			IK TO POINT WITHIN THE PROVINCE O OF PASSENGERS EN ROUTE.	F KZN ONLY.
12.49	LEFT ENT PROCEEL CHURCH. HOUSES TURN RIC PROCEEL PROCEEL HOSPITA SCHOOL, MADODA TURN LEI BLAAUBC PROCEEL AT KWAM PROCEEL OFFICE (I KWAMBH MATSHEF DEPOT. C SHOPPIN STATION	TER ROAD BETWEEN SECTI D STRAIGHT VIA IMBONGOL SECTIONS 1 PROCEED STI AND SECTION 3 TURN RIGH GHT AT CHECKERS SHOPPII D VIA MADADENI LIBRARY, N D STRAIGHT, AT ZENZELE S L ROAD BETWEEN SECTION TURN RIGHT AT ROAD INTH SHOPPING ENTERPRISE, T FT AT THE ROBOT ENTER R DSCH AREA, TURN RIGHT AT D STRAIGHT VIA QHUBIMFU IASHU STOP. TURN LEFT AT D STRAIGHT, TURN RIGHT A D STRAIGHT, TURN RIGHT A OSIZWENI) AND S.A.P.S. ST/ OKO (SAND SUPPLY DEPOF (ETSHENI SECTION, VIA KW DN THE THIRD ROAD FROM IG CENTER, TURN RIGHT AT OSIZWENI, AND TURN RIGH TAT AREA) VIA MILLENNIUI	NSHIP FROM MAGISTRATE OFFICE, M. ON 2 AND MUNICIPALITY OFFICES. TUI WENI CHURCH, VIA KHUZANI SHOPPIN RAIGHT AT FOUR WAY STOP ON ROAD IT AT KWAMABOYA. VIA EHASHINI STO NG CENTER VIA CLINIC SECTION 3, TU /IA BEER WHOLESALE DEPORT, VIA M. HOPPING CENTER, TURN RIGHT AND I 6 AND MADADENI HOSPITAL, TURN LI ERSECTION (ROAD BETWEEN SECTION URN RIGHT AT MADADENI BREWERY \ OAD TO OSIZWENI AND UTRECHT VIA TEMPANGENI, TURN LEFT ENTER OSIZ NDO S. P. SCHOOL AND VIA XOLANI HI TROAD INTERSECTION VIA OSIZWENI ATION, TURN LEFT PROCEED STRAIGH ATION, TURN STORE, AND MASH KHUZANI SHOPPING CENTRE, AND MASH KHUZANI SHOPPING CENTRE, AND MASH KHUZANI SHOPPING CENTRE, TURN R MCASH STORE. EMPOMPINI RETURN S	RN RIGHT AT BP GARAGE IG CENTRE VIA METHODIST DETWEEN RIVERSIDE P. VIA ST HOHN CHURCH, RN LEFT AT CLINIC, AND AZIBUYE TESTING STATION. TURN LEFT VIA MADADENI EFT AT AMAZULU HIGH N 6 AND SECTION7), VIA VIA MOYOMUHLE TAXI RANK, NINE MILE STOP, VIA ZWENI TOWNSHIP (SOUTH), GH SCHOOL. TURN RIGHT GANANI SHOPPING CENTRE, I BUSINESS ARE, VIA POST IT TO TOP TANK, TURN LEFT RIGHT AT COPHASINI, TURN LEFT AT IGHT VIA KWAMAKHANYA S STAR CENTRE AND FIRE STRAIGHT VIA KAKALASPAN
12.50	TURN LEI GRAVEL I	FT TO 31 ALLEN STREET AN	WITH VORTREKKER AND TURN LEFT 3 D TURN LEFT TO MEMEL ROAD R34 AN IT R N5 AND TURN RIGHT TO MAPOI S JSING THE SAME ROUTE.	ND TURN LEFT ON THE

		transport Department: Transport Province of KwaZulu-Nata	ıl	GAZETTE LGKZNG19-2018- AUG REGION: ALL
12.51	NQUTHU	TO LADYSMITH		
	THROUG PROCEEI ROBOT, 1	H DUNDEE ALONG VICTOR D ALONG R68, BYPASSING	ND ALONG P36/1 (R68), LEFT INTO RIA STREET, INTO KAREL LANDMA GLENCOE, LEFT INTO ALONG N1 DAD, AND PROCEEDS TO ILLING R REVERSE	N STREET, JOINING R68 AND 1-2 TO LADYSMITH. AT THE FIRST
12.52	MADADE	NI TO NEWCASTLE MALL.		
	TRADING TO MP1 S STREET, RIGHT TC PASSENC BUTHELE BHAMBA STATION P483, PAS	STORE, AND RETURN ALC STREET, PICK AND DROP, I PICK UP PASSENGERS, RI UNNAMED STREET PICK GERS, LEFT TO MR15 STRE ZI ROAD, LEFT TO PRINCE THA ROAD, LEFT TO DR. F , PASS AMAJUBA DISTRICT SS KWAMATHUKUZA, PICK	GHT TO MAD 9 (NKOSI MMJ NGUB UP PASSENGERS, RIGHT TO UNN ET, PICK UP PASSENGERS, RIGH SHINGANGE ROAD, PICK UP PAS MDLALOSE STREET, LEFT TO AM/	TO MP 1, PICK AND DROP, RIGHT UP PASSENGERS, RIGHT TO MM1 ANE), PICK UP PASSENGERS, AMED STREET, PICK UP T TO APARINCE MANGOSUTHU SENGERS, RIGHT TO NKOSI AJUBA ROAD, PASS BP PETROL TO DR. MANDELA ROAD, RIGHT TO TO ALLEN STREET, LEFT TO OAK

	transport Department: Transport Province of KwaZulu-Natal		GAZETTE LGKZNG19-2018- AUG REGION: ALL		
1)	Application Number: APP0102222	2)	Gazette Number: LGKZNG19-2018-AUG		
3)	Applicant: AUBREY DESMOND SNYMAN ID NO. 5307145183087 Association: AUSWENT TAXI ASSOCIATION	4)	Applicant Address: 22 MARIA CRESCENT WENTWORTH		
5)	Existing Licence Holder: NOT APPLICABLE ID NO. NOT APPLICABLE	6)	4052 Existing Licence Holder Address: NOT APPLICABLE		
7)	Type of application: NEW OPERATING LICENCE	8)	Operating Licence Number: LKNKZN0112962		
9) 11)	Vehicle Type: MINIBUS TAXI Region: DURBAN CENTRAL	10)	1 X 9-16 (SEATED) + 0 (STANDING)		
12.1					
	AUSWENT TAXI ASSOCIATION				
	1. FORWARD JOURNEY – WENTWORTH TO CITY				
	 FROM WENTWORTH STARTING POINT TO RANK 53B IN DURBAN Into St. Geran Grove, right into Treasure Beach Road, left into Ipanema Avenue, left into Oceandale Road, right into Treasure Beach Road, right into Nerissa Road, left into Highbury Road, into Quality Street, left into Ogle Road, right into Retreat Street, left into Alabama Road, right into Tara Road, right into Amoora Road, right into Cycas Road, right into Whitehead Road, left into Wiest Road, left into Victor Road, right into Croton Road, right into Nutreet, left into Bluff Road, left into Viest Road, left into Victor Lawler Road, left into Amoora Road, into Olive Grove, Right into Ixora Road, right into Sage Road, left into Milner Street, left into Balfour Road, into Jacobs Road, into Blamey Road, right into the on-ramp to the Southern Freeway (M4), along the Southern Freeway, left into the off-ramp to Moore Road, along Moore Road, right into Warwick Avenue OR 1.1. Right into Alice Street, right into Grey Street, left into Commercial Road, left into Field Street, right into Princ Edward Street, right into Soldiers Way and proceed to Rank 53B in Soldiers' Way. 				
12.2	3. INNER CIRCLE ROUTE DESCRIPTION				
	 FROM RANK NO.53B IN WARWICK AVENUE TO ADDINGTON HOSPITAL AND RETURN Into Market Link Road, right into Market Road, left into West Street, right into Point Road, left into South Beach Avenue/Bell Street – left into Prince Street, into Gillespie Street OR 3.1. Left into Erskine Terrace, along Erskine Terrace, left into Rutherford Street, right into Gillespie Street – left into West Street, left into Farewell Street, right into Smith Street, right into Warwick Avenue, into Rank 53B in Warwick Avenue. NB: PASSENGERS TO BE PICKED UP/DROPPED OFF ALONG THE ROUTE, ONLY AT TAXI STOPS PROVIDED BY THE MUNICIPALITY. 3.2. The following members are entitled to Route 3 without restriction : M. Samuels DBN 354110 and 354143 G.L. Booysen PMB 1265682 and L.W. J. Usher DBN 359816 3.3. The Remaining members of Auswent Taxi Association are allowed to use Route 3 as an "EXTENTION" of Route 1 and 2 in terms of Paragraph 9 and 10 of the Board Ruling of 9 March 2006 subject to the restrictions imposed in terms of Paragraph 10.1 of the Ruling which reads: " NO PASSENGERS MAY BE PICKED UP AFTER LEAVING RANK 53 B UNTIL REACHING ADDINGTON HOSPITAL, AND NO PASSENGERS MAY BE SET DOWN AFTER LEAVING ADDINGTON HOSPITAL UNTIL REACHING RANK 53 B FUTHER SUBJECT TO THEM NOT MAKING USE OF RANKS 44 AND 112". 				

		transport Department: Transport Province of KwaZulu-Natal			GAZETTE LGKZNG19-2018- AUG REGION: ALL
1)	Application	Number: APP0102223	2)	Gazette Number: LG	KZNG19-2018-AUG
3)	Applicant: S ID NO. 94022 Association:		4)	Applicant Address: P.O BOX 1264 DUNDEE 3000	
5)	Existing Lice	ence Holder: NOT APPLICABLE APPLICABLE	6)	Existing Licence Hol NOT APPLICABLE	der Address:
7)	Type of appl	ication: NEW OPERATING LICENCE	8)	Operating Licence N	umber: NOTAVAILABLE
9)	Vehicle Type	: MINIBUS	10)	1 X 15 (SEATED) + 0	(STANDING)
11)	Region: UM2	ZINYATHI			
12.1	PROCEE VICTORIA TO HELP SHEPSTO	POMEROY (VIA HELPMEKAAR) FROM DUN D ALONG SMITH STREET, TURN RIGHT INT A STREET, LEFT INTO WILSON STREET (R3 MEKAAR, FOLLOW R33 TO POMEROY, TUR DNE STREET, TURN LEFT INTO POMEROY N REVERSE.	O VIC 3), PR N INT	TORIA STREET (R68), OCEED ALONG WILS O SHEPSTONE STRE	PROCEED ALONG ON STREET, FOLLOW R33 ET, PROCEED ALONG
12.2	ALTERNA AT HEIDE OFFRAMI WITH EN RIGHT IN RISSIK S TURN LE RETURN ALTERNA HEIDELB JOHANNE PROCEEI NUGGET (M9), TUF NOORD S ALONG F	TO JOHANNESBURG: ATIVE ROUTE 1: FROM DUNDEE TAXI RANK ELBERG, FOLLOW N3 TO JOHANNESBURG, P INTO SIEMERT ROAD (M31), PROCEED W D STREET OFFRAMP INTO ANDERSON STF TO NUGGET STREET, TURN LEFT INTO CO TREET (M9), TURN RIGHT INTO DE VILLIER FT INTO NOORD STREET (JOHANNESBURG ALONG THE FORWARD ROUTE IN REVERS ATIVE ROUTE 2: FROM DUNDEE TAXI RANK ERG. AT HEIDELBERG TURN RIGHT INTO N ESBURG, TURN RIGHT INTO M2, PROCEED D WITH SIEMERT ROAD, INTO END STREET STREET, TURN RIGHT INTO COMMISSIONE RN RIGHT INTO DE VILLIERS STREET, TURN STREET (JOHANNESBURG RAILWAY STATIC ORWARD ROUTE REVERSE.	TURN (ITH S REET, MMIS S STR B RAIL () RO(13 TO(13 TO(13 TO(14 TO(14 TO(15 TO(15 TO(14 TO(15 TO(1	N RIGHT INTO M2, PRO IEMERT ROAD, INTO I PROCEED WITH AND SIONER STREET (R24 EET, TURN LEFT INTO WAY TAXI RANK), OF CEED AS PER ROUTE WARDS JOHANNESBL H M2 OFFRAMP INTO D ANDERSON STREET REET (R24), TURN RIG T WANDERERS STREET	DCEED WITH M2 END STREET, PROCEED ERSON STREET, TURN 4), TURN RIGHT INTO D WANDERERS STREET, FLOAD, LOAD AND ABOVE UP TO N3 AT IRG, FOLLOW N3 TO SIEMERT ROAD (M31), T, TURN RIGHT INTO GHT INTO RISSIK STREET ET, TURN LEFT INTO
12.3	FROM DU RIGHT IN KARL LAI R614, TU R602 TO TURN LE BYPASSI WITH N3 STREET, STREET) INTO PIN NEW GRE INTO MAS STREET, NO1 (CHU RIGHT IN	ATIVE ROUTE/S JNDEE TAXI RANK TURN RIGHT INTO SMITH TO VICTORIA STREET (R68), PROCEED ALO NDMAN STREET, PROCEED ALONG KARL L RN LEFT INTO R602, FOLLOW R602 TO WAS ELANDSLAAGTE, PROCEED ALONG R602, T FT INTO P32, TURN RIGHT INTO P325, PRO NG COLENSO, TURN LEFT INTO R103, PRO TO PIETERMARITZBURG, TURN RIGHT AT I TURN LEFT INTO MASUKWANA (EAST STR , TURN RIGHT INTO BOSHOFF STREET, TU E STREET TO CHURCH STREET TERMINAL EYTOWN ROAD LEFT INTO BHAMBATHA (G SUKWANA (EAST STREET), RIGHT INTO JAR LEFT INTO PIET- MARITZ STREET, LEFT IN JRCH / PINE) (KPC0031), AND RETURN INTO TO BERG STREET, RIGHT INTO EAST STRE WN ROAD AND PROCEED ALONG THE REM	ONG \ ANDM SBAN TURN CEED CEED BHAM EET), RN LE . NO1 REYT BU NE TO PI O CHU EET, L	/ICTORIA STREET (R6 MAN, TURN LEFT INTO K, FOLLOW R602 TO V LEFT INTO N11, FOLL TO P544, PROCEED TO FRERE, TURN LE BATHA (GREYTOWN TURN RIGHT INTO JA FT INTO PIET-MARITZ (CHURCH/ PINE) (KPC OWN ROAD) INTO CH OWN ROAD) INTO CH OWN STREET, TO CHUF JRCH STREET, LEFT I EFT INTO CHURCH S	68), TURN RIGHT INTO R614, PROCEED ALONG VESSESNEK, FOLLOW OW N11 TO LADYSMITH, TO COLENSO, FT INTO N3, PROCEED ROAD) INTO CHURCH BU NDLOVU (LOOP Z STREET, TURN LEFT C0031). URCH STREET, LEFT T, RIGHT INTO BOSHOFF RCH STREET TERMINAL NTO WEST STREET, TREET BECOMING OLD

		transport Department: Transport Province of KwaZulu-Natal		GAZETTE LGKZNG19-2018- AUG REGION: ALL
12.4	1. PASSE	ONS/RESTRICTIONS ENGERS MAY BE PICKED UP AND WHICH SHALL EXCLUDE BUS STO		TED TAXI RANKS OR TAXI
	LADYSMI	E INBOUND TRIP TO DURBAN, PIE TH, AND JOHANNESBURG NO PA GISTERIAL OF DUNDEE UNTIL RE/	SSENGERS MAY BE PICKED UP	ENROUTE FROM LEAVING
		E RETURN TRIP TO DUNDEE, NO RIAL DISTRICT OF DUNDEE.	PASSENGERS MAY BE SET DOW	N UNTIL REACHING THE
	PERMISS	OR RANKING ON PRIVATE PROF SION OF THE LANDLORD, A COPY IG THE OPERATING LICENCE		
	ROUTE, A	OUT HAVING ENTERED INTO AN A AS CONTEMPLATED BY SECTION ENGERS ON SUCH ROUTE IS NO D TO THE BOARD.	88 (2) (B) OF ACT 22 OF 2000, PIC	CKING UP OR SETTING DOWN
	ACCOMM	NKS, WHETHER ON-STREET OR O IODATED IN THE DEMARCATED A SEWHERE AT DESIGNATED HOLI	REA MAY OCCUPY THE RANK, E	
	OF ALL R	PERMITS OR LETTERS OF AUTHO ANKS IN MUNICIPAL ARREARS, II LAR IN RESPECT OF INTER-PRO	N PARTICULAR MAJOR TOWNS A	
		EHICLE MUST BE COVERED BY M / INSURANCE.	OTOR VEHICLE INSURANCE AS V	WELL AS PERSONAL
	HAS BEE IT TRANS HAVING I OR AS A	LOCATION OF ANY ROUTE OR P N APPROVED AND ALLOCATED II SPIRE THAT THE ROUTE OR POR BEEN APPROVED BASED ON INC RESULT OF AN ERROR. IN SUCH BOARD FOR CORRECTION.	N GOOD FAITH AND SUCH ROUTE FION THEREOF WILL, OR HAS CA DRRECT OR FALSE INFORMATIO	E WILL BE INVALID SHOULD USED CONFLICT DUE TO IT N SUPPLIED TO THE BOARD,
12.5	RIGHT IN TURN RIC PROCEE	UNDEE TAXI RANK TURN RIGHT I TO VICTORIA STREET (R68), PRC GHT INTO R68 FOLLOW R68 TO N D ALONG P50/3 TO NKANDLA TAX D ROUTE IN REVERSE.	CEED ALONG VICTORIA STREET QUTHU, TURN RIGHT AT NQUTHU	(R68), FOLLOW R68/R33, J (R68), RIGHT INTO P50/3,
12.6	SMITH S FOLLOW (R68/P54)	TO NQUTU FROM DUNDEE TAXI IREET, TURN RIGHT INTO VICTOI R68/R33, TURN RIGHT INTO R68), ACROSS P54 INTO P36/2, PROC D, LOAD AND ALONG THE FORWA	RIA STREET (R68), PROCEED ALC FOLLOW R68 TO NQUTHU, TURN EED ALONG P36/2 TURN LEFT IN	ONG VICTORIA STREET (R68), RIGHT AT NQUTHU
	THE PICK STRICTL NQUTHU THE ROU	ONS / RESTRICTIONS KING UP AND SETTING DOWN OF Y AND IN ACCORDANCE WITH AG TAXI ASSOCIATION DATED 2006. ITE MAY ONLY BE ALLOCATED TO TION HAVE BEEN MADE AND APF	REEMENT BETWEEN DUNDEE TA 01. 03. O THOSE MEMBERS AND VEHICLI	AXI ASSOCIATION AND
12.7	ALONG S STREET TURN RIG ACROSS	- DANNHAUSER FROM DUNDEE SMITH STREET, TURN RIGHT INTO (R68), TURN INTO KARL LANDMAI 3HT INTO R621, PROCEED ALON(THE BRIDGE INTO DANNHAUSEF USER TAXI RANK, OFF LOAD AND	VICTORIA STREET (R68), PROCE N, PROCEED ALONG KARL LAND G R621 TO HATTINGSPRUIT, FOLL R, TURN LEFT INTO MAIN STREET	EED ALONG VICTORIA MAN STREET, FOLLOW R68 LOW R621 TO DANNHAUSER, (R204) AND PROCEED TO



transport Department:

GAZETTE

LGKZNG19-2018-AUG **REGION: ALL**

12.8 FROM DUNDEE TAXI RANK TURN RIGHT INTO SMITH STREET, PROCEED ALONG SMITH STREET, TURN RIGHT INTO VICTORIA STREET (R68), PROCEED ALONG VICTORIA STREET (R68), TURN RIGHT INTO KARL LANDMAN STREET, PROCEED ALONG KARL LANDMAN, FOLLOW R68 TURN RIGHT INTO R621 PROCEED ALONG R621 TO HATTINGSPRUIT, FOLLOW R621 TO DANNHAUSER, FOLLOW R621 TO N11, TURN RIGHT INTO N11, FOLLOW N11 TO NEWCASTLE OFF RAMP, LEFT TO NEWCASTLE (ALLEN STREET), PROCEED ALONG ALLEN STREET TURN LEFT INTO TERMINUS STREET, PROCEED ALONG TERMINUS STREET, TURN RIGHT INTO NEWCASTLE TAXI RANK, OFFLOAD, LOAD AND RETURN ALONG THE FORWARD ROUTE IN REVERSE 12.9 DUNDEE TO LADYSMITH: FROM DUNDEE TAXI RANK TURN RIGHT INTO SMITH STREET. PROCEED ALONG SMITH STREET, TURN RIGHT INTO VICTORIA STREET (R68), PROCEED ALONG VICTORIA STREET (R68), TURN RIGHT INTO KARL LANDMAN STREET, PROCEED ALONG KARL LANDMAN STREET, TURN LEFT INTO R614, PROCEED ALONG R614, TURN LEFT INTO R602, PROCEED ALONG R602, TURN LEFT INTO N11, FOLLOW N11 TO LADYSMITH, PROCEED ALONG N11 STRAIGHT TO NEWCASTLE ROAD, PROCEED ALONG NEWCASTLE ROAD, TURN LEFT INTO WILLIS STREET, PROCEED WILLIS STREET, TURN RIGHT INTO ILLING STREET TAXI RANK, OFFLOAD ONLY. PROCEED ALONG ILLING STREET, TURN RIGHT INTO ALFRED STREET, TURN LEFT INTO CROWSHAW ROAD, PROCEED ALONG CROWSHAW ROAD, STRAIGHT INTO LYELL ROAD, PROCEED ALONG LYELL ROAD, AND TURN LEFT INTO LADYSMITH TAXI RANK, OFFLOAD, LOAD AND RETURN ALONG THE FORWARD ROUTE IN REVERSE 12.10 DUNDEE TO SITHEMBILE TOWNSHIP, GLENCOE FROM DUNDEE TAXI RANK TURN RIGHT INTO SMITH STREET, PROCEED ALONG SMITH STREET, TURN RIGHT INTO VICTORIA STREET (R68), PROCEED ALONG VICTORIA STREET (R68), TURN RIGHT INTO KARL LANDMAN STREET, PROCEED ALONG KARL LANDMAN STREET, TURN LEFT INTO R614, PROCEED ALONG R614 INTO GLENCOE, TURN LEFT INTO BIGGAR STREET OR UITHOEK STREET, ACROSS MAIN STREET TO SITHEMBILE, OFFLOAD, LOAD AND RETURN ALONG THE FORWARD ROUTE IN REVERSE. DUNDEE TO GERMISTON ALTERNATIVE 1 FROM DUNDEE TAXI RANK TURN RIGHT INTO SMITH STREET. 12.11 PROCEED ALONG SMITH STREET, TURN RIGHT INTO VICTORIA STREET (R68), PROCEED ALONG VICTORIA STREET (R68), TURN RIGHT INTO KARL LANDMAN STREET, PROCEED ALONG KARL LANDMAN STREET (R68), FOLLOW R68, TURN RIGHT INTO R621, FOLLOW TO N11 TO HATTINGSPRUIT, FOLLOW R621 TO DANNHAUSER, FOLLOW R621 TO N11, TURN RIGHT INTO N11, FOLLOW N11 TO NEWCASTLE, PROCEED THOUGH NEWCASTLE TURN LEFT INTO R34 TOWARD (MEMEL), PROCEED ALONG R34 TO MEMEL, FOLLOW R34 TO VREDE, FOLLOW R34 TO CORNELIA (R103), FOLLOW R103, FOLLOW R103 TO VILLIERS, PROCEED ALONG R103 AND TURN RIGHT INTO N3, FOLLOW N3 TO HEIDELBERG, PROCEED AND ALONG N3 TO VOSLOORUS, PROCEED WITH N3 OFF RAMP INTO BARRY MARAIS ROAD (R21/MET43), PROCEED TO BOKSBURG/VOSLOORUS TAXI RANK PROCEED ALONG BARRY MARAIS ROAD (R21/MET 43) ON RAMP, INTO N3, PROCEED WITH N3, TO N17 OFF RAMP INTO OLIVIER ROAD (M53), PROCEED WITH M53 TO GERMISTON RAILWAY STATION TAXI RANK, OFFLOAD, LOAD AND RETURN ALONG THE FORWARD ROUTE IN REVERSE. ALTERNATIVE FROM DUNDEE TAXI RANK PROCEED AS PER ROUTE 14.1 ABOVE UP TO NEWCASTLE. BYPASS NEWCASTLE AND PROCEED ALONG N11 TO VOLKSRUS INTO LAINGSNEK STREET, PROCEED ALONG LAINGSNEK STREET, TURN LEFT INTO JOUBERT STREET, PROCEED ALONG JOUBERT STREET, TURN RIGHT INTO DAN PIENAAR STREET (R543), PROCEED ALONG DAN PIENAAR STREET, TURN RIGHT INTO R23, FOLLOW R23 TO STANDERTON (BOTHA STREET), PROCEED ALONG BOTHA STREET, TURN LEFT INTO LOMBAARD STREET, PROCEED ALONG LOMBAARD STREET, TURN LEFT INTO KROG STREET, PROCEED ALONG KROG STREET, EXIT STANDERTON ON R23, FOLLOW R23 PAST GREYLINGSTAD, FOLLOW R23 PAST BALFOUR, FOLLOW R23 TO HEIDELBERG, AT HEIDELBERG TURN RIGHT INTO N3 TOWARDS JOHANNESBURG, FOLLOW N3 TO VOSLOORUS, PROCEED WITH N3 OFF RAMP INTO BARRY MARAIS ROAD (R21/MET43), PROCEED TO BOKSBURG/VOKSLOORUS TAXI RANK, PROCEED ALONG BARRY MARAIS ROAD (R21/MET 43), ONRAMP INTO N3, PROCEED WITH N3 TO N17 INTERCHANGE, PROCEED WITH N3 RIGHT TO GERMISTON (N17 EAST), PROCEED WITH N17 OFF RAMP INTO OLIVIER ROAD (M53), PROCEED WITH M53 TO GERMISTON RAILWAY STATION TAXI RANK. OFFLOAD, LOAD AND RETURN ALONG THE FORWARD ROUTE IN REVERSE.

		transport Department: Transport Province of KwaZulu-Natal		GAZETTE LGKZNG19-2018- AUG REGION: ALL
12.12	RIGHT IN KARL LAN R621 PRO TURN RIO	JNDEE TAXI RANK TURN RIG TO VICTORIA STREET (R68) NDMAN STREET, PROCEED DCEED ALONG R621 TO HA GHT INTO P38, PROCEED AL	GHT INTO SMITH STREET, PROCEED ALO 9, PROCEED ALONG VICTORIA STREET (ALONG KARL LANDMAN STREET, FOLLO 17INGSPRUIT, FOLLOW R621 TO DANNH ONG P38 TO ANNIEVILLE, KWAMDAKAN RWARD ROUTE IN REVERSE.	R68), TURN RIGHT INTO OW R68 TURN RIGHT INTO IAUSER, FOLLOW R621,
	CONDITIO		AT ANNIVILLE AS PER THE INSTRUCTION	ON OF DUNDEE TAXI
	RIGHT IN BROWNIN PROCEEL STREET	JNDEE TAXI RANK TURN RIG TO VICTORIA STREET (R68) NG STREET, PROCEED ALO D ALONG UNION STREET, T	GHT INTO SMITH STREET, PROCEED AL), PROCEED ALONG VICTORIA STREET (NG BROWNING STREET, TURN RIGHT IN URN LEFT INTO ARGYLL STREET, PROC ANNIEVILLE, KWAMDAKANE TAXI RANK, N REVERSE.	(R68), TURN LEFT INTO NTO UNION STREET, CEED ALONG ARGYLL
12.13	FROM DL ALONG N STREET I MAIN RO, PROCEEI WITH J. S DUTCH R ONLY AT ROAD, TL AND RET REVERSE	I3 OFF RAMP INTO M13, PRO PINETOWN, AND OFFLOAD AD M31, PROCEED WITH OL D WITH STAPPLETON ROAD S. MARWICK HIGHWAY (M13 ROAD (M13), PROCEED WITH YMCA. PROCEED WITH ALI JRN LEFT INTO CRABBLE S URN AS PER RETURN ROU E.	OUTE ROUTE UP TO THE N3, PROCEED WITH OCEED WITH OLD MAIN ROAD (M31), TU ONLY. PROCEED WITH MOODLE STREE D MAIN ROAD, TURN RIGHT INTO STAP (M5), TURN LEFT INTO J. S. MARWICK H ONRAMP, INTO N3, PROCEED WITH N3 OLD DUTCH ROAD STRAIGHT INTO ALI CE STREET (M4) TURN LEFT INTO ALBE TREET, TURN LEFT INTO OSBORNE STR TE BELOW AND THE REMAINDER OF TH	RN RIGHT INTO MOODLE T, TURN RIGHT INTO OLD PLETON ROAD (M5) HIGHWAY (M13), PROCEED OFFRAMP INTO OLD ICE STREET, OFFLOAD RT STREET, THEN UMGENI REET, OFFLOAD AND LOAD
	FROM DU FERRY, F PROCEEL GREYTOW N3- OFF F TURN RIC STAPPLE HIGHWAY OFFRAMI STREET, STREET, STREET, THE REM CONDITION JOURNEY	PROCEED TO KEATS DRIFT, D TO PIETERMARITZBURG, WN ROAD TO ONRAMP TO N RAMP INTO M13, LEFT INTO GHT INTO MODDLE STREET GHT INTO OLD MAID ROAD (TON ROAD (M5) PROCEED Y (M13), PROCEED WITH J. S P INTO OLD DUTCH ROAD (I OFFLOAD ONLY AT YMCA. THEN INTO UMGENI ROAD, TO OSBORNE TAXI RANK, C IAINDER OF THE FORWARD ONS/RESTRICTIONS NO PIC	THE SAME ROUTE UP TO POMEROY, PF PROCEED TO GREYTOWN, PROCEED T ENTERING ALONG NEW GREYTOWN RC 33, PROCEED WITH N3, BYPASS CATO F OLD MAIN ROAD (M31), PROCEED WITH PINETOWN, OFFLOAD ONLY. PROCEED M31), PROCEED WITH OLD MAIN ROAD WITH STAPPLETON ROAD (M5), TURN LI S. MARWICK HIGHWAY (M13), INTO N3, F M13), PROCEED WITH OLD DUTCH ROAD PROCEED WITH ALICE STREET (M4) TUF TURN LEFT INTO CRABBLE STREET, TL OFFLOAD AND LOAD AND RETURN AS PE ROUTE IN REVERSE. KING UP OF PASSENGERS IS ALLOWED ASSENGERS IS PERMITTED ON THE RE	TO NEW HANOVER, AND DAD, PROCEED WITH NEW RIDGE, PROCEED ALONG HOLD MAIN ROAD (M31), DWITH MOODLE STREET, M31, TURN RIGHT INTO EFT INTO J. S. MARWICK PROCEED WITH N3 D STRAIGHT INTO ALICE RN LEFT INTO ALBERT JRN LEFT INTO ALBERT JRN LEFT INTO OSBORNE ER RETURN ROUTE AND D ON THE FORWARD
	RETURN AVENUE	ROUTE FROM DURBAN TO JOIN EPSON ROAD, UMGEN N FREEWAY (N3) AND PROC	DUNDEE FROM OSBOURNE STREET TA II ROAD INTO LEOPOLD STREET, CANOI CEED ALONG N3 AND THE REMAINDER (NGATE ROAD, INTO THE
12.14	FROM DI RIGHT IN PROCEEI	TO VICTORIA STREET (R68) D ALONG P33-2 TURN LEFT	GHT INTO SMITH STREET, PROCEED AL), PROCEED ALONG VICTORIA STREET (INTO P192, PROCEED ALONG P192 TUR OFFLOAD, LOAD ALONG THE FORWARD	(R68), FOLLOW P33-2, IN INTO P359, FOLLOW P359
12.15	FROM DL PROCEEI CONRHIL	JNDEE TAXI RANK TURN RIC D ALONG SMITH STREET, T L STREET, AND PROCEED /	GHT INTO SMITH STREET, PROCEED ALU URN RIGHT INTO VICTORIA STREET (R6 ALONG CORNHILL STREET STRAIGHT IN RWARD ROUTE IN REVERSE.	ONG SMITH STREET, 8), TURN LEFT INTO

	2 94			
		transport		GAZETTE
		Department: Transport		LGKZNG19-2018- AUG
Laisson a	Autre State	Province of KwaZulu-Natal		REGION: ALL
12.16	2. DUNDE	E TO RORKE DRIFT (VIA BON DOU/DE WAAL).	
	RIGHT IN WILSON S BON DOU	UNDEE TAXI RANK TURN RIGHT INTO SMITH TO VICTORIA STREET (R68), PROCEED ALON STREET (R33), PROCEED ALONG WILSON ST) PROCEED ALONG P190 TO RORKE DRIFT, S HE FORWARD ROUTE IN REVERSAL.	G VICTORIA STREET (R6 REET, FOLLOW R33, TUR	8), TURN LEFT INTO N LEFT INTO P190 (VIA
	3. DUNDI	EE - POMEROY (VIA HELPMEKAAR).		
	RIGHT IN (R33), PR TURN INT	JNDEE TAXI RANK TURN RIGHT INTO SMITH TO VICTORIA STREET (R68), PROCEED ALON OCEED ALONG WILSON STREET, FOLLOW R O SHEPSTONE STREET, PROCEED ALONG S K AND RETURN ALONG THE FORWARD ROU	G VICTORIA STREET, LEF 33 TO HELPMEKAAR, FOL SHEPSTONE STREET, TUF	T INTO WILSON STREET LOW R33 TO POMEROY,
12.17	RIGHT IN PROCEEL	JNDEE TAXI RANK RIGHT INTO SMITH STREE TO VICTORIA STREET (R68), PROCEED ALON D ALONG P33-2 TO WASBANK, PROCEED ALC K TAXI RANK, OFFLOAD, LOAD, RETURN ALO	G VICTORIA STREET (R6 NG P33-2, TURN LEFT IN	8), FOLLOW P33-2, TO STATION STREET,
12.18	LEFT INTO 3) TO VR OFFLOAE CHURCH RANK, AN CRESCEN AND RET	NDEE TAXI RANK TURN RIGHT INTO SMITH S O VICTORIA STREET (R68), PROCEED WITH F (HEID TOWN STRAIGHT INTO CHURCH STRE O ONLY. FROM VRYHEID TAXI RANK TURN LE STREET STRAIGHT INTO STRETCH CRESCE ID OFFLOAD ONLY. FROM RAILWAY STATION IT, PROCEED INTO CHURCH STREET, TURN JRN ALONG CHURCH STREET, INTO R33 ANI D ROUTE IN REVERSE	868/33 BECOMING R33, PF ET, TURN RIGHT INTO VR FT INTO CHURCH STREE NT, TURN LEFT INTO RAIL I TAXI RANK TURN RIGHT RIGHT INTO VRYHEID TAX	ROCEED WITH R33(P34- RYHEID TAXI RANK, T, PROCEED ALONG WAY STATION TAXI INTO STRECH XI RANK, LOAD ONLY
12.19	PROCEEI CORPOR	NDEE TAXI RANK TURN RIGHT INTO SMITH S O ALONG SMITH STREET, TURN RIGHT INTO O ATION STREET, PROCEED STRAIGHT INTO D ORWARD ROUTE IN REVERSE.	VICTORIA STREET (R68),	TURN LEFT INTO
12.20	RIGHT IN	JNDEE TAXI RANK TURN RIGHT INTO SMITH TO VICTORIA STREET (R68), AND TURN RIGH ALONG FORWARD ROUTE IN REVERSE.		
12.21	RIGHT IN HAJEE JA HAJEE JA COMMER PROCEEI VICTORIA	NDEE TAXI RANK TURN RIGHT INTO SMITH S TO VICTORIA STREET (R68), TURN RIGHT INT MAL STREET, AND TURN RIGHT INTO PEACE MAL STREET INTO FORESTDALE, OFFLOAD, CIAL STREET, PROCEED ALONG COMMERCI O ALONG WILSON STREET, TURN RIGHT INTO STREET (R68), AND TURN LEFT INTO TAXI F	O HAJÉE JAMAL STREET VALE, OFFLOAD AND LO LOAD. FROM FORESTDA AL STREET STRAIGHT IN VICTORIA STREET (R68	, PROCEED ALONG AD. PROCEED WITH LE TURN RIGHT INTO TO WILSON STREET,
12.22	9.5. PEAC	EVALE / FORESTDALE.		
	LEFT INT BROWNIN INTO UNI PICK N P	JNDEE TAXI RANK TURN RIGHT INTO SMITH O VICTORIA STREET (R68), TURN LEFT INTO IG STREET STRAIGHT INTO MPATI ROAD, OF ON STREET, PROCEED ALONG UNION STREE AY CENTRE, OFFLOAD, LOAD. PROCEED ALC SFIELD STREET TO SPAR, OFFLOAD, LOAD.	BROWNING STREET, AND FLOAD, LOAD. FROM MP ET, TURN LEFT INTO KAR) PROCEED ALONG ATI ROAD TURN RIGHT L LANDMAN STREET TO

CONTINUES ON PAGE 130 - PART 2

This gazette is also available free online at www.gpwonline.co.za



KwaZulu-Natal Province KwaZulu-Natal Provinsie

ISIFUNDAZWE SAKWAZULU-NATALI

Provincial Gazette • Provinsiale Koerant • Igazethi Yesifundazwe


(Registered at the post office as a newspaper) • (As 'n nuusblad by die poskantoor geregistreer) (Irejistiwee njengephephandaba eposihhovisi)

PIETERMARITZBURG

Vol. 12

6 SEPTEMBER 2018 6 SEPTEMBER 2018 6 KUMANDULO 2018 No. 1993

PART2 OF 2



q

	transport Department: Transport Province of KwaZulu-Natal	GAZETTE LGKZNG19-2018- AUG REGION: ALL
12.23	FROM DUNDEE TAXI RANK TURN RIGHT INTO SMITH STREE RIGHT INTO VICTORIA STREET (R68), PROCEED ALONG VIC TURN RIGHT INTO R68, FOLLOW R68 TO NQUTHU, PROCEEL R68 UP TO R34, TURN RIGHT INTO R34, FOLLOW R34 TO ME LEFT TOWARDS EMPANGENI (R34), PROCEED ALONG R34 T ROAD, TURN RIGHT INTO WEIGHTMAN STREET TAXI RANK, FORWARD ROUTE IN REVERSE.	TORIA STREET (R68), FOLLOW R68/R33, O ALONG R68 TO BABANANGO, FOLLOW LMOTH, FOLLOW R34 TO NKWALENI, TURN O EMPANGENI, STRAIGHT INTO MAIN
	ALTERNATIVE FROM DUNDEE TAXI RANK TURN RIGHT INTO SMITH STREE LEFT INTO VICTORIA STREET (R68), PROCEED ALONG VICTO VRYHEID, TURN RIGHT INTO VRYHEID BYPASS (R34) PROCE INTO R66, AND PROCEED TO ULUNDI TAXI RANK, OFFLOAD TO R34, FOLLOW R34 TO MELMOTH, FOLLOW R34 TO NKWA (R34), PROCEED ALONG R34 TO EMPANGENI STRAIGHT INTO WEIGHTMAN STREET TAXI RANK, OFFLOAD, LOAD AND RET REVERSE.	DRIA STREET (R68), FOLLOW R68/R33 TO EED ALONG R34 TOWARDS ULUNDI (R34), ONLY. FROM ULUNDI TAXI RANK RETURN LENI, TURN LEFT TOWARDS EMPANGENI O MAIN ROAD, TURN RIGHT INTO
12.24	FROM DUNDEE TAXI RANK TURN RIGHT INTO SMITH, PROCI INTO VICTORIA STREET (R68), PROCEED ALONG VICTORIA S PROCEED ALONG WILSON STREET, FOLLOW R33 TO HELPM PROCEED ALONG PASS POMEROY FOLLOW R33 TO TUGEL/ ROUTE IN REVERSE.	STREET, LEFT INTO WILSON STREET (R33), IEKAAR, FOLLOW R33 TO POMEROY
12.25	DUNDEE TO STRATHFORD FARM FROM DUNDEE TAXI RANK TURN RIGHT INTO SMITH STREE COMMERCIAL STREET FOLLOW R33 TO STRATHFORD FARM THE SAME ROUTE.	

1)	Applic	cation N	transport Department: Transport Province of KwaZulu-Natal	2)	Gazette Number: LG	GAZETTE LGKZNG19-2018- AUG REGION: ALL KZNG19-2018-AUG
3)	ID NO	. 45011	E SEBEKO 20460087 MADADENI TAXI OWNERS ASSOCIATION	4)	Applicant Address: P.O BOX 14193 MADADENI 2951	
5)			nce Holder: NOT APPLICABLE PPLICABLE	6)	Existing Licence Hol NOT APPLICABLE	der Address:
7)	Туре	of appli	cation: NEW OPERATING LICENCE	8)	Operating Licence N	umber: 250848
9)	Vehic	le Type	MINIBUS	10)	1 X 15 (SEATED) + 0	(STANDING)
11)	Regio	n: AMA	JUBA			
12.1	FR	OM NE	WCASTLE TO VEREENIGING			
	ST AN TH TU TH	REET A ID TURI IE GENO IRN LEF IE SAME	WCASTLE TAXI RANK EXIT WITH VOLKTRE ND TURN LEFT TO 31 ALLEN STREET AND N LEFT TO R51 AND TURN RIGHT TO ROAD GHERTZOG STREET TURN RIGHT WITH ST TT TO BEACON FIELD ENTER TO APPROVE E ROUTE.	D TURI D N3 A FADICI	N LEFT TO ROAD R34 ND TURN LEFT R54 T TY AND TURN LEFT T	TURN RIGHT TO R103 O VEREENIGING ENTER O UNION STREET AND
12.2	FR VC PR ST DU	COM NE OORTRE COCEED RAIGH	LE TO DUNDEE. WCASTLE APPROVED TAXI RANK PROCEI KKER STREET TURN LEFT TO KIRKLAND TURN LEFT TO N11 PROCEED STRAIGHT VIA HUTTERNSPRUT TURN LEFT TO DUN APPROVED TAXI RANK RETURN WITH SAM	STRE	ET, TURN RIGHT ENTI N LEFT TO R621 VIA N ENTER LANDMAN STF	ER ALLEN STREET, IDH ENTER PROCEED REET TURN LEFT ENTER
12.3	FR AC PR RIC BL TO VI/ PR CE	COM MA CROSS GHT AT COCEED GHT AT OODRIV VRYHE A VRYH ROCEED	LE TO EMPANGENI. DADENI SECTION 6 AND NEWCASTLE TAX IERMINUS STREET INTO VOORTREKKER ALLEN STREET PROCEED STRAIGHT VIA D STRAIGHT TURN RIGHT TO P483 ROAD V UTRECHT ROAD INTERSECTION ENTER F VER ENTER R33 ROAD AND R34 PROCEEL EID, TURN RIGHT AT CROSS ROADS BEFC EID PROCEED STRAIGHT VIA MELMOTH, T D STRAIGHT ON R34 ENTER EMPANGENI N ENTER ?A? TAXI RANK EMPANGENI, RETU TLE.	STREI ARBC /IA BL/ R34 R0 D STR/ DRE EN DRE EN TURN MAIN F	ET, TURN LEFT AT KIF R PARK SUBURB, TU AAUBOSCH OSIZWEN DAD PROCEED STRAI AIGHT VIA STILWATEF NTERING VRYHEID PF LEFT AT ENKWALINI N OAD TURN RIGHT AT	RKLAND STREET, TURN RN LEFT INTO N11 ROAD II TO UTRECHT, TURN GHT TURN LEFT AT R BP GARAGE ON ROAD ROCEED ON R34 ROAD NDUNDULU AREA BOXER SHOPPING
12.4	FF VC RIC	ROM NE DORTRE GHT TO	LE TO LADYSMITH. WCASTLE APPROVED TAXI RANK PROCE KKER STREET TURN LEFT AT KIRKLAND N11 JOIN CRAWCHAW STREET, TURN LE WITH THE SAME ROUTE TO NEWCASTLE.	STREE	ET, TURN RIGHT ENTE	ER ALLEN STREET, TURN
12.5	IMI	PONDO	/BAHLOKAZI.			
	GL PR PR NC AU CH BA CH RIC	JRTHEF ROCEED CANDU JCTION IEMPSF HLOKA	WCASTLE APPROVED TAXI RANK, TURN I RLAND STREET, TURN RIGHT AT SCOTTS STRAIGHT VIA CAPRICORNA HOTEL, EN VIA CALTEX GARAGE (PETROL), VIA RICI COMBINED SCHOOL, TURN LEFT AT CHEN SALE, TURN RIGHT TO ROAD D502 TO EK FORD ROAD, PROCEED STRAIGHT. AT CHI ZI HIGH SCHOOL. RETURN WITH THE SAN ORD WATER WORKS. RETURN WITH THE S CHELMSFORD DAM. RETURN WITH THE S	STREE TER B HVIEW MSFOF USEN EMPSI ME RO SAME	ET, VIA PICK N PAY SH OUNDARY STREET A / CIVIC HALL, VIA BAB RD ROAD, VIA FARME I YOUTH DEVELOPME FORD DAM, TURN RIG AD R621 FROM HAIGH ROUTE FROM GIJIMA	HOPPING CENTRE, T LENOXTON TOWNSHIP, IS SCRAP YARD, VIA RS ASSOCIATION ENT CENTRE, ENTER GHT INTO ROAD R621 TO H SCHOOL VIA SCHOOL R621, TURN

	transport Department: Transport Province of KwaZulu-Natal	GAZETTE LGKZNG19-2018- AUG REGION: ALL
12.6	NEWCASTLE TO NORMANDIEN. FROM NEWCASTLE TAXI RANK EXIT WITH TERMINUS STREET TUR TURN RIGHT WITH SCOTT STREET TO LENNOXTON WITH ROAD P3 RETURNING USING SAME ROUTE.	
12.7	NEWCASTLE TO ESTCOURT. FROM NEWCASTLE APPROVED TAXI RANK, TURN RIGHT AT VOOR STREET, TURN RIGHT ENTER ALLEN STREET, TURN RIGHT TO N11 TURN TO PETERS ROAD, TURN RIGHT TO COLENSE ROAD, TURN L ROAD, TURN RIGHT TO HARDING STREET ENTER APPROVED ESTO THE SAME ROUTE TO NEWCASTLE.	, TURN LEFT TO HELPMEKKAR, EFT TO R103, ENTER ALEXANDRA
12.8	NEWCASTLE TO PITERMARITZBURG. FROM NEWCASTLE APPROVED TAXI RANK PROCEED ACROSS TEF VOORTREKKER STREET, TURN LEFT TO KIRKLAND STREET, TURN TURN LEFT TO N11, TURN LEFT TO HELPMEKKAR ROAD, TURN RIG INDUSTRIAL, TURN RIGHT TO COLENSO ROAD, TURN RIGHT TON3, TURN LEFT TO EAST STREET ENTER PIETERMARITZBURG APPROV SAME ROUTE TO NEWCASTLE.	RIGHT ENTER ALLEN STREET, SHT TO PETERS ROAD THROUGH , TURN LEFT TO CHURCH STREET,
12.9	NEWCASTLE TO DURBAN. FROM NEWCASTLE APPROVED TAXI RANK, PROCEED ACROSS TE VOORTREKKER STREET, TURN LEFT INTO KIRKLAND STREET, TUR PROCEED STRAIGHT, TURN RIGHT TO N11, TURN LEFT TO HELPME ROAD, TURN RIGHT TO COLENSO ROAD, TURN LEFT TO R103, TUR STREET, TURN LEFT TO ALBERT ROAD, TURN RIGHT TO MNGENI R TAXI RANK CORNER OF UMNGENI ROAD AND OSBORN ROAD. RETU NEWCASTLE.	RN RIGHT ENTER ALLEN STREET EKKAR, TURN RIGHT TO PETERS RN LEFT TO N3, TURN LEFT TO ALICE ROAD ENTER APPROVED DURBAN
12.10	MADADENI TO SECTION 6 IN NEWCASTLE TO NONGOMA. FROM MADADENI SECTION 6 PROCEED STRAIGHT TO CAVAN FARM INTERSECTION ENTER P483 ROAD, VIA OSIZWENI TO UTRECHT, TU INTERSECTION ENTER R34 ROAD PROCEED STRAIGHT VIA NHLAZ/ BLOOD RIVER ENTER R33 AND R34 TO VRYHEID PROCEED STRAIG REACHING VRYHEID ON REACHING R34 ROAD PROCEED STRAIGH ENTER R69 ROAD LOUWSBURG, PROCEED STRAIGHT VIA DRIEFON RIGHT ENTER R618 ROAD VIA NGOME FOREST, VIA BENEDICT HOS PROCEED STRAIGHT ENTER NONGOMA TAXI RANK, RETURN SAM AND NEWCASTLE.	JRN RIGHT AT UTRECHT ROAD ADELO SCHOOL, TURN LEFT AT GHT AT CROSS ROADS BEFORE IT VIA BHEKUZULU TOWNSHIP NTEIN, VIA CORONATION, TURN SPITAL TO NONGOMA TOWN
12.11	FROM APPROVES TAXI RANK IN NEWCASTLE PROCEED STRAIGHT VOORTREKKER STREET, TURN LEFT AT KIRKLAND STREET, TURN STRAIGHT, VIA ARBOR PARK SUBURB, TURN LEFT ENTER N11 ROA ROAD VIA OSIZWENI ROAD TO UTRECHT, TURN RIGHT AT UTRECH ROAD. PROCEED STRAIGHT AT BLOOD RIVER CROSSROAD PROCE ROAD TO NQUTHU APPROVED TAXI RANK DESTINATION, RETURN	RIGHT AT ALLEN STREET PROCEED AD THEN TURN RIGHT INTO P483 IT ROAD INTERSECTION ENTER R34 EED ACROSS R33 ROAD ENTER P54
12.12	FROM APPROVED TAXI RANK IN NEWCASTLE PROCEED STRAIGHT VOORTREKKER STREET, TURN LEFT AT KIRKLAND STREET, TURN STRAIGHT, VIA ARBOR PARK SUBURB. TURN LEFT ENTER N11 ROA VIA OSIZWENI TO UTRECHT, TURN RIGHT AT UTRECHT ROAD INTE PROCEED STRAIGHT AT BLOOD RIVER PROCEED STRAIGHT ACRO NQUTHU, TURN LEFT AT KWAGRACE SHOPPING CENTRE PROCEED MONDLO. TURN LEFT TO MONDLO TAXI RANK. RETURN SAME ROU	RIGHT AT ALLEN STREET PROCEED AD, TURN RIGHT INTO P483 ROAD RSECTION ENTER ROAD R34 ROAD. DSS R33 ROAD ENTER P54 ROAD TO D STRAIGHT ON THAT ROAD ENTER
12.13	FROM NEWCASTLE TAXI RANK AND FROM MADADENI SECTION 6 T RANK IN NEWCASTLE PROCEED STRAIGHT ACROSS TERMINUS ST STREET, TURN LEFT AT KIRKLAND STREET, TURN RIGHT AT ALLAN STRAIGHT VIA ARBOR PARK SUBURBS, TURN LEFT ENTER N11 RO. RIGHT INTO P483 PROCEED STRAIGHT TURN LEFT AT CAVERN RO RETURN THE SAME ROAD TO CAVERN ROBOT, TURN LEFT AT ROB OSIZWENI TO UTRECHT, TURN RIGHT AT UTRECHT ROAD INTERSE	REET, INTO VOORTREKKER N STREET (MAIN STREET) PROCEED AD PROCEED STRAIGHT, TURN BOT TO (PICK UP POINT) SECTION 6 30T, ENTER P483 ROAD, VIA

	transport	GAZETTE
	Department: Transport	LGKZNG19-2018- AUG
LESSING STREET	Province of KwaZulu-Natal	REGION: ALL
12.14	NEWCASTLE TO FRANKFORT	
	FROM NEWCASTLE TAXI RANK EXIT WITH VOORTREKKER ST STREET AND TURN LEFT TO 31 ALLEN STREET AND TURN LE AND TURN LEFT TO R34 ENTER WITH BACK STREET FRANKFO NAMAHADI STREET ENTER INTO APPROVED TAXI RANK IN FF SAME ROUTE.	FT TO ROAD R34 TURN RIGHT TO R103 ORT WITH RIGHT AND TURN RIGHT
12.15	NEWCASTLE TO VREDEFROM. NEWCASTLE TAXI RANK EXIT WITH VOLKTREKKER STREET T LEFT TO 31 ALLEN STREET AND TURN LEFT TO VREDE AND T KERK STREET AND TURN RIGHT WITH CILLERS STREET TO A RETURN USING THE SAME ROUTE.	URN RIGHT TO R543 TURN LEFT WITH
12.16	FROM NEWCASTLE TAXI RANK EXIT VOLTREKKER STREET TO TO31 ALLEN STREET AND TURN LEFT TO ROAD R34 TO MEME TO APPROVED MEMELSDORP TAXI RANK AND RETURN USING	EL TURN RIGHT WITH EELIFEES STREET
12.17	FROM NEWCASTLE TO WITBANK	
	FROM NEWCASTLE TAXI RANK EXIT WITH VOLTREKKER STRE STREET AND TURN LEFT INTO 31 ALLEN STREET ENTER VOL AMESFOORT N11 ENTER WITH SCHEOING STREET TURN LEF R39 TO MARGEZON ENTER WITH R39 TURN RIGHT TO R17 TU R545 CHURCH STREET TURN RIGHT WITH CLER STREET TUR PROVINCIAL ROAD TO WITBANK ENTER WITH PROVINCIAL ST STREET TURN LEFT TO EADIE STREET IN WITBANK TO APPRO	KRUST WITH LAINGSNEK STREET TO T TO SYBRAND VAN NIE KERK STREET IRN LEFT TO R39 TO BETHAL ENTER WITH IN LEFT WITH R545 TURN LEFT TO IREET TURN RIGHT TO VOLKTREKER
12.18	FROM NEWCASTLE TAXI RANK ENTER TERMINUS STREET, TU TURN LEFT INTO ALLEN STREET PROCEED STRAIGHT. TURN INTO ALLEN STREET PROCEED STRAIGHT, TURN LEFT NEAR TO CHARLESTOWN ENTER LANGS NEL STREET AT VOLKRUS DE KOCK STREET INTO R543, PROCEED STRAIGHT TO VUKUZ R543 ENTER VAN REBECK STREET AT WAKKERSTROOM, TUF STRAIGHT THROUGH WAKKERSTROOM ENTER R54 PROCEED (MABLOLA)	LEFT AT KIRKLAND STREET, TURN LEFT RTI OFFICE ROAD PROCEED STRAIGHT T PROCEED STRAIGHT, TURN RIGHT AT ZAKHE TOWN SHIP PROCEED ALONG RN LEFT AT KRUGER STREET PROCEED
12.19	NEWCASTLE TO PIET RETIET.	
	FROM NEWCASTLE TAXI RANK EXIT WITH VOLKTREKKER STE STREET AND TURN LEFT TO 31 ALLEN STREET AND TURN LE VOLKRUST WITH LAINGSNEK STREET AND TURN RIGHT TO R AMABOLA ENTER WITH R543 TO PIET RETIEF ENTER WITH KE END STREET AND TURN LEFT WITH BRAND STREET AND TUR APPROVED TAXI RANK IN PIET RETIEF AND RETURN USING T	FT VOLKRUST ROAD N11 ROAD TO OAD R543 TO WAKKERSTROOM TO RUGER STREET AND TURN WITH WEST RN LEFT WITH MARK STREET ENTER INTO
12.20	FROM NEWCASTLE TAXI RANK EXIT WITH VOLTREKKER STRE STREET AND TURN LEFT TO 31 ALLEN STREET ENTER TO VO AMEEFOORT N11 ENTER WITH SCHEPING STREET, TURN LEF R39 TO MARGEZON ENTER WITH R39 TURN RIGHT TO R17, TU LEFT N17 ERMELO ROAD ENTER TO BETHAL SCHWEPING ST TURN LEFT AND TURN RIGHT TO CLER STREET TO APPROVE USING THE SAME ROUTE.	LKRUST WITH LAINGSNEK TO T TO SYBRANDS VAN NIE KERK STREET JRN RIGHT TO R39 TO BETHAL TURN REET, TURN LEFT TO CHURCH STREET
12.21	FROM NEWCASTLE TO ERMELO.	
	FROM NEWCASTLE TAXI RANK EXIT WITH VOLKTREKKER STE STREET AND TURN LEFT TO 31 ALLEN STREET AND TURN LE ENTER TO VOLKRUST WITH LAINGSNEK STREET AREMESFOI WITH KIRK STREET AND TURN RIGHT TO JOUBERT STREET A TURN RIGHT TO NAUDE STREET TO APPROVED ERMELO TAX ROUTE.	FT TO JOIN N11 ROAD TO VOLKRUST RT ENTER WITH N11 ROAD TO ERMELO ND TURN LEFT TO ENNIS STREET AND (I RANK AND RETURN USING THE SAME
12.22	FROM NEWCASTLE TAXI RANK EXIT WITH VOLTREKER STREE AND TURN LEFT TO 31 ALLEN STREET, TURN LEFT TO N11 RO WITH LAINGNEK STREET, TURN LEFT TO SAREL CILLIERS STI VOLKRUST TAXI RANK AND RETURN RIGHT WITH LOUWES ST STREET RETURNING USING THE SAME ROUTE.	DAD VOLKRUST ENTER TO VOLKRUST REET AND TURN RIGHT INTO APPROVED

	24	transport		0 A 7FTTF
2		transport Department:		GAZETTE
		Transport		AUG
-	SAME	Province of KwaZulu-Natal		REGION: ALL
12.23	FROM NE	WCASTLE TO SECUNDA		
	STREET A ENTER TO RIGHT TO RIGHT TO R546 AND APPROVE RETURNI	AND TURN LEFT TO 31 ALLE O VOLKRUST WITH LAINGSN O DANPIENAAR STREET RO/ O LOMBATH STREET AND TU O TURN RIGHT TO A LUTHUL ED SECUNDA TAXI RANK WI NG THE SAME ROUTE.	WITH VOLTREK STREET AND TURN LEF IN STREET AND TURN LEFT TO JOIN N11 NEK STREET AND TURN LEFT TO JOUBE AD R23 ENTER TO STANDERTON WITH B JRN LEFT TO BOUMANN STREET R50 AN I STREET AND TURN LEFT TO SEOKODI TH PAUL KRUGER STREET EXIT WITH E	ROAD TO VOLKRUST RT STREET AND TURN OTHA STREET AND TURN D TURN RIGHT TO ROAD BENG ENTER TO
12.24	NEWCAS	STLE TO AMERSFOORT.		
	AND TUR	N LEFT TO 31 ALLEN STREE EK STREET N11 AMERSFOO	WITH TERMINUS STREET TURN LEFT WI ET AND JOIN N11 ROAD TO VOLKRUST EI ORT ENTER WITH SCHEDING STREET INT	NTER VOLKRUST WITH
12.25	FROM TA KIRKLANI DRAKENS TURN RIC TURN LEI CENTRE,	D STREET, TURN LEFT INTC SBURG DRIVE PROCEED ST GHT INTO AMETHYST ROAD FT INTO VICTORIA ROAD PR	TREET TURN LEFT AT VOORTREKKER S ALLEN STREET, PROCEED STRAIGHT T RAIGHT, VIA MONTE VISTA, TURN LEFT PROCEED STRAIGHT TURN RIGHT AT D ROCEED STRAIGHT VIA AMAJUBA LODGE TO ALLEN STREET PICK AND DROP TO A	URN RIGHT AT INTO AQUAMARINE DRIVE, RAKENSBURG DRIVE, E, CHECKERS SHOPPING
12.26	KIRKLANI PARK SU OSIZWEN STRAIGH STRAIGH PROCEEI INTERSE	D STREET TURN RIGHT AT A BURB TURN LEFT ENTER N II, UTRECHT TURN RIGHT A T TURN LEFT AT BLOODRIV T TO STILWATER BP GARAG O ON R34 TO BHEKZULU TO CTION ENTER R66 ROAD TO	CEED STRAIGHT ACROSS TERMINUS STI ALLEN STREET (MAIN STREET) PROCEEI 11 ROAD, PROCEED STRAIGHT TURN RIG T UTRECHT ROAD INTERSECTION ENTE ER ROAD INTERSECTION ENTER R33 AN GE TURN RIGHT AT CROSS ROAD BEFOF WNSHIP ENTER R69 ROAD TO LOUWSB MAGUDU, TURN LEFT ENTER N2 ROAD N SAME ROUTE TO NEWCASTLE.	D STRAIGHT TO ARBOR GHT INTO R483 TO R R34 ROAD PROCEED ID R34 PROCEED RE REACHING VRYHEID URG TURN LEFT AT ROAD
12.27	TURN LEI PARK SU R621 ROA	FT KIRKLAND STREET, TURI BURB, TURN RIGHT INTO N ⁷ AD TO SKOBARIN SETTLEMI IRN LEFT TO DANNHAUSER	R TERMINUS STREET, TURN LEFT AT VON N RIGHT INTO ALLEN STREET PROCEED 11 ROAD PROCEED STRAIGHT TO BALLE ENT PROCEED STRAIGHT TURN RIGHT E APPROVED TAXI RANK, RETURN WITH S	STRAIGHT TO ARBOR INGICH TURN LEFT INTO INTER DANNHAUSER
12.28	NEWCAS	TLE TO UTRECHT.		
	AND TUR	N LEFT TO 31 ALLEN STREE D TURN LEFT TO UTRECHT	VOORTREKKER STREET TURN LEFT TO T AND TURN LEFT TO JOIN N11 ROAD T INTO APPROVED TAXI RANK AND RETU	URN RIGHT TO UTRECHT
12.29	VOORTRI ALLEN ST PROCEEL ROAD INT R33 ROAL PROCEEL	EKKER STREET PROCEED S REET PROCEED STRAIGHT D STRAIGHT, TURN RIGHT II RERSECTION ENTER R34 RC D AND R34 PROCEED STRA D STRAIGHT ENTER R33 RO	CEED STRAIGHT ACROSS TERMINUS ST STRAIGHT, TURN LEFT AT KIRKLAND STF VIA ARBOR PARK SUBURB, TURN LEFT NTO P483 VIA OSIZWENI TO UTRECHT, T DAD PROCEED STRAIGHT, TURN LEFT A IGHT TO VRYHEID, TURN LEFT AT STILW AD TO PAULPIETERSBURG TURN RIGHT ETERSBURG TAXI RANK. RETURN SAME	REET, TURN RIGHT AT ENTER N11 ROAD URN RIGHT AT UTRECHT T BLOOD RIVER ENTER ATER BP GARAGE T AT KRUGER STREET
12.30	VOORTRI ALLEN ST PROCEEL ROAD INT R33 ROAI PROCEEL	EKKER STREET PROCEED S REET PROCEED STRAIGHT D STRAIGHT, TURN RIGHT II RERSECTION ENTER R34 RC D AND R34 PROCEED STRA D STRAIGHT ENTER R33 RO	CEED STRAIGHT ACROSS TERMINUS ST STRAIGHT, TURN LEFT AT KIRKLAND STF VIA ARBOR PARK SUBURB, TURN LEFT NTO P483 VIA OSIZWENI TO UTRECHT, T OAD PROCEED STRAIGHT, TURN LEFT A IGHT TO VRYHEID, TURN LEFT AT STILW AD TO PAULPIETERSBURG TURN RIGHT ETERSBURG TAXI RANK. RETURN SAME	REET, TURN RIGHT AT ENTER N11 ROAD URN RIGHT AT UTRECHT T BLOOD RIVER ENTER ATER BP GARAGE T AT KRUGER STREET

	transport Department: Transport Province of KwaZulu-Natal	GAZETTE LGKZNG19-2018- AUG REGION: ALL
12.31	FROM NEWCASTLE TAXI RANK EXIT WITH VOLKTREKER STI STREET AND TURN LEFT 31 ALLEN STREET AND TURN TO J VOLKRUST WITH LAINGSNEK STREET AND TURN LEFT TO J DANPIENAAR STREET ROAD R23ENTER STANDERTON WITH STREET ENTER TO APPROVED STRANDERTON TAXI RANK I AND RETURN USING THE SAME ROUTE.	OIN ROAD N11 TO VOLKRUST TO ENTER OUBERT AND TURN RIGHT TO I BOTHA STREET TURN RIGHT TO VRY
12.32	NEWCASTLE TO WITBANK.	
	FROM NEWCASTLE TAXI RANK EXIT WITH VOLTREKKER STI STREET AND TURN LEFT INTO 31 ALLENSTREET ENTER VOL AMESFOORT N11 ENTER WITH SCHEOING STREET TURN LE R39 TO MARGEZON ENTER WITH R39 TURN RIGHT TO R17 T R545.	LKRUST WITH LAINGSNEK STREET TO EFT TO SYBRAND VAN NIE KERK STREET
12.33	FROM MADADENI CHECKERS LEFT TO BEER WHOLESALE, T SECTION 2 TURN RIGHT TO MAJUBA COLLEGE PASS MAGIS AT INGAGANE RIVER PROCEED TO MATUKUZA ROBOT PRO KARBOCHEM, TURN LEFT ENTER ROAD N11 AND TURN RIGI LEFT R34 RIGHT R103 RIGHT N3 RIGHT M2 NORTH LEFT TO AND RETURN.	TRATE OFFICE PROCEED TO TURN RIGHT CEED STRAIGHT TO RAILWAY STATION HT INTO ALLEN STREET TO NEWCASTLE
12.34	MADADENI TO NEWCASTLE.	
	FROM KWAHOFINA ECANAN SECTION NEW SETTLEMENT HI STRAIGHT ON ROAD BETWEEN SECTION 3 AND RIVERSIDE STRAIGHT VIA METHODIST CHURCH VIA SECTION 1 CLINIC , RANK PROCEED STRAIGHT, TURN LEFT AT KWAMAVUSO C LEFT AT LUTHERAN CHURCH PROCEED STRAIGHT, TURN R GARAGE, VIA AMAJUBA DISTRICT OFFICE IKHWEZI SECTION ROBOT, TURN RIGHT TO INGAGANE INTERSECTION, TURN F INGAGANE RIVER VIA RAILWAY STATION MATUKUSA NEW T (MATUKUSA) ROBOT PROCEED STRAIGHT VIA RAILWAY ST/ ROAD N11 AND TURN RIGHT INTO ALLEN STREET TO NEW PROCEED ON ALLEN STREET ENTER NEWCASTLE, TURN LE VOORTREKKER STREET PROCEED STRAIGHT ACROSS TER THE SAME ROUTE TO MADADENI TOWNSHIP.	HOUSING AT FOUR WAY STOP PROCEED AND TAXI RANK, TURN RIGHT AT SECTION 1 ORNER HOUSE PROCEED STRAIGHT, TURN IGHT EMBONGOLWENI CHURCH, VIA BP N AND VIA SAPS STATION MADADENI AT RIGHT AT THE ROBOT CROSSING OWNSHIP AT KEYWAY MOTORS ATION KARBOCHEM, TURN LEFT ENTER ASTLE, VIA ARBOR PARK TOWN HOUSES, EFT AT KIRKLAND STREET, TURN RIGHT AT
	OR TURN RIGHT AT KEYWAY MOTORS ROBOT INTO ALBERT WE NEWCASTLE TEXTILE INDUSTRIES AND HEAVY ENGINEERIN ENGINE GARAGE. VIA FOUR WAY STOP PROCEED STRAIGH TESTING STATION, TURN RIGHT ENTER HARDWICK STREET HARDING STREET PROCEED STRAIGHT, TURN RIGHT AT BF INTO ALLEN STREET PROCEED STRAIGHT, TURN LEFT AT K VOORTREKKER STREET PROCEED STRAIGHT ACROSS TER APPROVED TAXI RANK. RETURN WITH SAME ROUTE TO MA	NG INDUSTRY. PROCEED STRAIGHT VIA IT, TURN RIGHT AT ROBOT VIA KARDBRO T, TURN LEFT AT KINGS HOTEL INTO P GARAGE AND BRAD LOWS FURNISHERS, IRKLAND STREET, TURN RIGHT INTO MINUS STREET ENTER NEWCASTLE
12.35	FROM MADADENI LIBRARY AND COMMUNITY HALL, TURN LE AT ROBOT, AND PROCEED TO AMAJUBA COLLEGE, MAGIST LIBRARY, TURN RIGHT TO ROAD INTERSECTION BETWEEN KWASBALI TAVERN (BETWEEN 2 AND 3), TURN LEFT METHO CLINIC, KHUZANI SHOPPING CENTRE, PROCEED STRAIGHT MUNICIPALITY OFFICE, IKHWEZI SECTION/POLICE STATION, INGAGANE ROAD INTERSECTION. TURN RIGHT AT THE ROB MATUKUSA NEW TOWNSHIP AT KEYWAY MOTORS (MATUKU RAILWAY STATION KARBOCHEM. TURN LEFT ENTER ROAD NEWCASTLE INTO ARBOR PARK TOWN HOUSES, PROCEED TURN LEFT AT KIRKLAND STREET, TURN RIGHT AT VOORTF TERMINUS STREET ENTER APPROVED NEWCASTLE TAXI RJ MADADENI TOWNSHIP	RATE OFFICE. OR FROM MADADENI SECTION 2 AND 3, TURN LEFT TO DIST CHURCH, PROCEED TO SECTION 1 TO BP GARAGE, AMAJUBA DISTRICT , TURN RIGHT AT ROBOT, TURN RIGHT TO OT CROSSING INGAGANE RIVER TO JSA) ROBOT PROCEED STRAIGHT TO N11 AND RIGHT INTO ALLEN STREET TO ON ALLEN STREET ENTER NEWCASTLE. REKKER STREET PROCEED ACROSS



Transport Province of KwaZulu-Natal



REGION: ALL

12.36 FROM MADADENI HIGH SCHOOL, TURN RIGHT AT EMATSHENI AMHLOPHE TO ENYOKENI SECTION 3, TURN LEFT VODACOM CONTAINERS TO BHEKUKUPHIWA RESTAURANT, LEFT AT EHASHINI STOP TO ST JOHN CHURCH, TURN RIGHT TOWARDS SHOPRITE CENTRE, RIGHT AT CLINIC NO.7, TO KWASBALI TAVERN, TURN LEFT AT METHODIST CHURCH, TO CLINIC NO.1 AT SECTION 1 TO SECTION1, TURN LEFT AT BP GARAGE, TO AMAJUBA MUNICIPALITY OFFICE, INTO IKHWEZI SECTION, TO MADADENI POLICE STATION, TURN RIGHT AT ROBOT, RIGHT AT INGAGANE INTERSECTION ROBOT, ENTER ROAD 0483 FROM UTRECHT, OSIZWENI TO NEWCASTLE, TURN RIGHT AT KEYWAY MOTORS TO EMABHODI, PROTECTION SERVICE TURN ENTER RIGHT ALLEN STREET AT KEYWAY MOTORS PROCEED STRAIGHT, INTO RAILWAY STATION, KARBOCHEM OFF-RAMP TURN LEFT ENTER N11, TURN RIGHT AT ALLEN STREET TO NEWCASTLE, PROCEED ON ALLEN STREET, TURN LEFT AT KIRKLAND STREET, TURN RIGHT AT VOORTREKKER STREET, PROCEED ACROSS TERMINUS STREET ENTER APPROVED NEWCASTLE TAXI RANK. RETURN WITH SAME ROUTE TO MADADENI TOWNSHIP ALTERNATE: ROUTE STARTING POINT SAME AS ABOVE BUT AT KEYWAY MOTORS PROCEED STRAIGHT, TO RAILWAY STATION, TO KARBOCHEM OFF-RAMP, TURN LEFT ENTER N11, TURN RIGHT AT ALLEN STREET TO NEWCASTLE, PROCEED STRAIGHT INTO ARBOR PARK SUBURBS PROCEED ALONG TERMINUS STREET ENTER NEWCASTLE APPROVED TAXI RANK. RETURN SAME ROUTE TO MADADENI TOWNSHIP FROM ZENZELE SHOPPING CENTRE, TURN RIGHT AT MADADENI HOSPITAL, TURN LEFT AT THOKOZA SHOPPING CENTRE, TURN RIGHT AT SCHOOL FOR DEAF, TURN LEFT CLINIC NO.5, SECTION5, VIA 12.37 NTOBEKO L. P. SCHOOL, TURN LEFT OR RIGHT AMAJUBA COLLEGE, VIA MAGISTRATE OFFICE, VIA POLICE STATION, TURN RIGHT TO INGAGANE INTERSECTION, TURN RIGHT AT THE ROBOT CROSSING INGAGANE RIVER, VIA MATUKUSA NEW TOWNSHIP. AT KEWAY MOTORS (MATUKUSA) ROBOT TURN RIGHT AT INTERSECTION BETWEEN 5 AND 2 TOWARDS BEER WHOLESALE. TURN LEFT AT ROBOT. PROCEED. TURN LEFT AT CLINIC 3 SECTION 3 VIA KWASIBALI TAVERN, TURN LEFT AT METHODIST, VIA SECTION I, VIA AMAJUBA DISTRICT OFFICE, VIA KHUZANI SHOPPING CENTER, LEFT AT BP GARAGE, VIA MAGISTRATE VIA AMAJUBA DISTRICT, VIA IKHWEZI SECTION, TURN RIGHT AT MADADENI POLICE STATION ROBOT, PROCEED STRAIGHT TURN RIGHT INTO P483 ROAD TO MATUKUSA NEW SETTLEMENT (PICK AND DROP) PROCEED STRAIGHT, TURN AT KEWAY MOTORS INTO ASIPHEPHE ROAD PROCEED STRAIGHT ENTER ALBERT WESSELS DRIVE TO NEWCASTLE TEXTILE INDUSTRIES OFFLOAD AND LOAD ALL AROUND TEXTILE INDUSTRIES OR RETURN WITH SAME ROUTE TO MADADENI APPROVED TAXI RANK. PROCEED TURN LEFT AT CLINIC 3 SECTION 3 VIA KWASBALI TAVERN, LEFT AT METHODIST, VIA SECTION 1, VIA AMAJUBA DISTRICT OFFICE, VIA KHUZANI SHOPPING CENTER, LEFT AT BP GARAGE VIA MAGISTRATES OFFICE VIA AMAJUBA DISTRICT VIA IKHWEZI SECTION, RIGHT AT MADADENI POLICE STATION ROBOT, PROCEED TO NEWCASTLE OR RETURN WITH SAME ROUTE TO APPROVED CHECKERS TAXI RANK. FROM BREWERY (SORGHUM BEER) TOWN MILES TAVERN (KWAMSIMANGO), TURN LEFT AT BREWERY, 12.38 VIA ITHALA INDUSTRIAL SITE AT SECTION 6, TURN RIGHT ACROSS ROAD MOYOMUHLE TAXI RANK, TURN RIGHT AT KWADLAMINI CORNER HOUSE BETWEEN HOSPITAL AND SECTION 6, PROCEED STRAIGHT, TURN LEFT ZENZELE SHOPPING CENTER AT SECTION 5, PROCEED BETWEEN SECTION5 AND MADADENI HOSPITAL. TURN RIGHT AT ROAD INTERSECTION SHORT HOMES. VIA CRIPPLE CENTRE VIA EDUCATION (OFFICE CIRCUIT OFFICE) ROAD BETWEEN SECTION 5 OPENING VELD, VIA AMAJUBA TECHNOLOGY CENTRE, LEFT ENTER ROAD FROM OLD KZT DEPOT, BEER WHOLESALER, VIA AMAJUBA COLLEGE, VIA MAGISTRATE OFFICE PROCEED STRAIGHT TO INGAGANE RIVER, VIA MATUKUSA NEW TOWNSHIP. AT KEWAY MOTORS (MATUKUSA) ROBOT PROCEED STRAIGHT VIA RAILWAY STATION, KARBOCHEM, TURN LEFT ENTER ROAD N11 AND RETURN RIGHT INTO ALLEN STREET TO NEWCASTLE, VIA ARBOR PARK TOWN HOUSES, PROCEED ON ALLEN STREET ENTER NEWCASTLE, TURN LEFT AT KIRKLAND STREET, TURN RIGHT AT VOORTREKKER STREET, PROCEED ACROSS TERMINUS ENTER APPROVED NEWCASTLE TAXI RANK. RETURN WITH SAME ROUTE TO MADADENI TOWNSHIP. 12.39 FROM N SECTION TAXI RANK KWANYEMBE, TURN RIGHT ENTER P SECTION ENTER ROAD FROM P1 STOP, VIA POST BOX, TURN LEFT AT STAFFORD CLINIC OR RIGHT. TURN RIGHT ENTER M SECTION. TURN RIGHT AT ROAD INTERSECTION VIA DEDANGIFUNDE HIGH SCHOOL, TURN LEFT MUZIKAYISE JUNIOR PRIMARY, TURN RIGHT ENTER L SECTION STRAIGHT TURN LEFT ON ROAD BETWEEN SECTION 7 AND SECTION 6 TO MADADENI BREWERY VIA VIRGINIA SUPERMARKET, VIA MADADENI

		transport Department:		GAZETTE LGKZNG19-2018-
	ANALITE SALATE	Transport Province of KwaZulu-Nata	I	AUG REGION: ALL
12.40	TURN LEF HOSPITAI AMAJUBA MAGISTR ROBOT R ASIPHEPH AND LIGH ALTERNA	T RASTA PAZZA SHOP, ST ., TURN RIGHT AT INTERSI TECHNOLOGY CENTRE, T ATES OFFICES AND MADA OAD 483, VIA MATUKUSA N HE ROAD, PROCEED STRA IT INDUSTRIES. TIVE ROUTE	HOUSE RIGHT, ENTER ROAD BETWEEN RAIGHT, VIA ZENZELE SHOPPING COM ECTION, VIA CRIPPLE CENTRE AND VIA URN LEFT ENTER SECTION 2, VIA AMA DENI POLICE SERVICE, TURN LEFT AT I IEW SETTLEMENT, AT AMATUKUSA ROI IGHT ENTER ALBERT WESSELS ROAD, ULAKAHLE CRÈCHE, VIA MCEBOWOLW	I R-SECTION AND SECTION 6, IPLEX, VIA MADADENI CIRCUIT OFFICE, VIA JUBA COLLEGE, VIA INGAGANE INTERSECTION BOT, TURN RIGHT INTO VIA EMABHODINI TEXTILE
	TURN RIG AT HOUSI MADADEN CIRCUIT (COLLEGE STATION, PROCEEL STRAIGH ACROSS ROUTE T	GHT AT MCEBOWOLWAZI P E L597, TURN RIGHT AT MA NI HOSPITAL, TURN RIGHT OFFICE, VIA AMAJUBA TEC TURN RIGHT AT ASIPHEP O STRAIGHT, VIA PROTECT T, TURN LEFT AT KIRKLAN TERMINAL STREET, ENTEF O MADADENI SECTION.	RIMARY SCHOOL, TÜRN LEFT AT L POS AZULU HIGH SCHOOL, TÜRN LEFT AT ZE AT ROAD INTERSECTION, VIA CRIPPLE HNOLOGY, TÜRN LEFT, ENTER SECTIO E AND SAPS STATION, PROCEED STRA HE ROAD, ENTER ALBERT WESSELS RO ION SERVICES, TÜRN RIGHT, ENTER AI D STREET, TÜRN RIGHT AT VOORTREK R NEWCASTLE APPROVED TAXI RANK A	ST OFFICE BOX, TURN LEFT ENZELE SUPERMARKET, VIA CENTRE, VIA EDUCATION IN 2 ROAD, VIA AMAJUBA AIGHT, VIA IKHWEZI DAD, VIA AMABHODINI LLEN STREET, PROCEED KER STREET, PROCEED ND RETURN WITH SAME
12.41	STORE, T REST ON MKHULUM GO STRAI AT EKHAM RIGHT AT INDUSTRI COMMUN UTRECHT RETURN I RAMP, TU ARBOR P	URN RIGHT STRAIGHT, AC THE RIGHT, ENTER P 1 SE KHULU STORE, TURN RIGH IGHT VIA EKUPHAKAMENI MDUZE LIQUOR STORE L S MADADENI BREWERY VIA IES, VIA BINDA BUILDING M ITY CENTRE. AT ROBOT TI - STRAIGHT ACROSS INGA RIGHT TO ALBERT WESSE IRN LEFT ENTER N11 ABOI ARK STRAIGHT INTO TOWI	RAVEL ROAD, VIA SIZAMOKUHLE PRIMA ROSS THE THEKU RIVER/BUTHELEZI SI CTION (MTN ARIAL) BUHLEBOMSHADO T AT KUSAKUSA/SOMETHING XM SECT STORE, TURN LEFT AT LOKOTHWAYO E ECTION, VIA MADODA BUTCHERY AND VIRGINIA SUPERMARKET, VIA MADADE MATERIAL SUPPLY STORE, STRAIGHT M JRN RIGHT ENTER MAIN ROAD FROM N AGANE RIVER ROBOT TO THE NEXT RO LS DRIVE OR STRAIGHT, VIA RAILWAY S JT 1 KILOMETER DRIVE TURN RIGHT IN N (ALLEN STREET) TURN LEFT AT KIRKI R APPROVED NEWCASTLE TAXI RANK.	HOP 1087, VIA HLONIPHANI SHOP, TURN LEFT AT ION, VIA EYAKHO COMPLEX BRICK BLOCKS, TURN RIGHT CAFÉ ENTERPRISE, TURN ENI LIGHT TEXTILE IOYOMUHLE TAXI RANK VIA IEWCASTLE TO OSIZWENI BOT VIA KEYWAY MOTORS, STATION KARBOCHEM OFF- TO ALLEN STREET, VIA
12.42	FROM P1 THE CORI VIA EYAK LOKOTHW PROCEEL SECTION MOTORS TURN LEF PROCEEL VIA CIRCU AMAJUBA ACROSS TURN RIG WESSELS ACROSS ENTER H/ HARDWIC PROCEEL STREET,	NER PROCÈÉD STRAIGHT, HO SHOPPING COMPLEX F VAYO BRICK & TILE SUPPL D, STRAIGHT TURN RIGHT, 6, TURN LEFT PROCEED S SPARES. PROCEED STRAI T AT ZENZELE SHOPPING D STRAIGHT TURN RIGHT E JIT OFFICE, VIA AMAJUBA COLLEGE, VIA MAGISTRA ROBOT, TURN RIGHT ON F BHT KEYWAY ROBOT ENTE 5 DRIVE, VIA EMABHODINI 4 WAY STOP TURN RIGHT ARDWICK STREET, TURN (CK STREET PROCEED STRA D STRAIGHT, TURN LEFT. A TURN RIGHT AT VOORTRE	TRAIGHT TO KWAMAKHULUKHULU SUF TURN RIGHT ENGULUBENI OR KUSAKU PROCEED STRAIGHT VIA EKHAMDUZE S Y, TURN RIGHT AT EKHAMDUZELIQUOF AT INTERSECTION, ENTER ROAD BETW TRAIGHT, VIA AMAZULU HIGH SCHOOL GHT ON ROAD BETWEEN MADADENI HO CENTRE ENTER ROAD BETWEEN SECT INTER ROAD SECTION 5 AND OPEN VEI TECHNOLOGY CENTRE PROCEED STRAI TES OFFICE, VIA MADADENI POLICE ST 483 ROAD, TO NEWCASTLE, VIA MATUF R ASIPHEPHE ROAD PROCEED STRAI PROCEED STRAIGHT VIA ENGINE GARA AT ROBOT INTO FARADAY STREET, VIA DR PROCEED STRAIGHT, VIA VLAM CRE AIGHT, TURN LEFT KINGS HOTEL ENTEF LLEN STREET PROCEED STRAIGHT, TU KKER STREET PROCEED STRAIGHT, TE AME ROUTE TO P1 SECTION7.	JSA ENTER M-SECTION 7, STORE, TURN LEFT AT R STORE ENTER L SECTION VEEN SECTION 7 (L0 AND , TURN LEFT AT EYETHU OSPITAL AND SECTION 6, TION 5 MADADENI HOSPITAL, LD, VIA CRIPPLE CENTRE, AIGHT TURN LEFT, VIA ATION PROCEED STRAIGHT (USA NEW SETTLEMENT, GHT ENTER ALBERT AGE, PROCEED STRAIGHT AGE, PROCEED STRAIGHT AGE, PROCEED STRAIGHT AGE, DROCEED STRAIGHT AGE, TURN RIGHT AT R HARDING STREET JRN LEFT AT KIRKLAND



Department: Transport Province of KwaZulu-Natal GAZETTE LGKZNG19-2018-AUG

REGION: ALL

12.43 FROM KWABESTER (TURN OFF TO ISCOR), VIA HOSTEL, VIA EGESINI, RIGHT AT ROAD INTERSECTION, RIGHT AT ZENZELE T-JUNCTION (BETWEEN 4 AND 5), VIA WALL TO WALL SHOP, VIA SURGERY, VIA EZINCWADINI, VIA MAZIBUYE TESTING STATION, LEFT OF RIGHT VIA AMAJUBA COLLEGE, VIA MAGISTRATES OFFICE, VIA POLICE STATION, TURN RIGHT AT INGAGANE INTERSECTION AND ROBOT. AT KEYWAY MOORS PROCEED STRAIGHT VIA RAILWAY STATION, VIA KARBOCHEM, TURN LEFT OR ENTER N11 ROAD, TURN RIGHT AT ALLEN STREET, VIA ARBOR PARK, POLICE STATION/NEWCASTLE HIGH SCHOOL, TURN LEFT AT KIRKLAND STREET, TURN RIGHT AT VOORTREKKER STREET PROCEED ACROSS TERMINUS STREET ENTER APPROVED NEWCASTLE TAXI RANK. RETURN WITH SAME ROUTE TO MADADENI TOWNSHIP OR FROM BESTER STOP T-DISJUNCTION (ISCOR PTY LTD), TURN OFF. TURN LEFT AT EMATSHENI AMHLOPHE PROCEED STRAIGHT VIA OLD KZT DEPOT, VIA WORLD OF PRAISE CHURCH, TURN RIGHT AT T-JUNCTION, TURN LEFT AT ROBOT BEER WHOLESALE, ENTER ROAD BETWEEN SECTION 2 EAST AND SECTION 5 WEST, TURN RIGHT PROCEED ON ROAD, VIA SECTION 5, AMAJUBA COLLEGE, MAGISTRATES OFFICE AND POLICE STATION PROCEED TO INGAGANE T-JUNCTION, TURN RIGHT TO INGAGANE INTERSECTION, AT KEWWAY MOTORS (MATUKUSA) ROBOT PROCEED STRAIGHT VIA RAILWAY STATION KARBOCHEM, TURN LEFT ENTER ROAD 11 AND TURN RIGHT INTO ALLEN STREET TO NEWCASTLE. VIA ARBOR PARK TOWN HOUSES, PROCEED ON ALLEN STREET ENTER NEWCASTLE, TURN LEFT AT KIRKLAND STREET, TURN RIGHT AT VOORTREKKER STREET PROCEED ACROSS TERMINUS STREET ENTER APPROVED NEWCASTLE TAXI RANK. RETURN WITH SAME ROUTE TO MADADENI TOWNSHIP. 12 44 FROM KWAHOFINA CANAN SECTION NEW SETTLEMENT HOUSING AND THE RIVERSIDE PROCEED STRAIGHT ON ROAD BETWEEN SECTION 3 AND RIVERSIDE HOUSING AT FOUR WAY STOP PROCEED STRAIGHT VIA METHODIST CHURCH VIA SECTION 1 CLINIC AND TAXI RANK,TURN RIGHT AT SECTION 1 RANK PROCEED STRAIGHT TURN LEFT AT KWAMAVUSO CORNER HOUSE PROCEED STRAIGHT TURN LEFT AT LUTHERAN CHURCH PROCEED STRAIGHT TURN RIGHT AT EMBONGOLWENI CHURCH.VIA BP GARAGE VIA AMAJUBA DISTRICT OFFICE IKHWEZI SECTION AND VIA SAPS STATION MADADENI AT ROBOT TURN RIGHT TO INGAGANE INTERSECTION,TURN RIGHT AT THE ROBOT CROSSING INGAGANE RIVER VIA MATUKUSA NEW TOWNSHIP AT KEYWAY MOTORS (MASTUKUSA) ROBOT PROCEED STRAIGHT VIA RAILWAY STATION KARBOCHEM,TURN LEFT ENTER ROAD N'11 AND TURN RIGHT INTO ALLEN STREET TO NEWCASTLE,VIA ARBOR PARK TOWN HOUSES,PROCEED ON ALLEN STREET ENTER NEWCASTLE, TURN LEFT AT KIRKLAND STREET, TURN RIGHT AT VOORTREKKER STREET PROCEED STRAIGHT ACROSS TERMINUS STREET TAXI RANK RETURN WITH SAME ROUTE TO MADADENI TOWNSHIP.TURN RIGHT AT KEYWAY MOTORS ROBOT INTO ALBERT WESSWLS ROAD VIA EMABHODINI(NEWCASLE TEXTILE INDUSTRIES AND HEAVY ENGINEERING INDUSTRY), PROCEED STRAIGHT ENGEN GARAGE VIA FOUR WAY STOP PROCEED STRAIGHT,TURN RIGHT AT ROBOT VIA KARDBRO TESTING STATION, TURN RIGHT ENTER HARDWICK STREET, TURN LEFT AT KINGS HOTEL INTO HARDING STREET PROCEED STRAIGHT, TURN RIGHT AT BP GARAGE AND BRADROWS FURTHERS,INTO ALLEN STREET PROCEED STRAIGHT,TURN LEFT AT KIRKLANDS STREET,TURN RIGHT INTO VOORTRKKER STREET PROCEED STRAIGHT ACROSS TERMINUS STREET ENTER NEWCASTLE APPROVED TAXI RANK RETURN WITH SAME ROUTE TO MADADENI TOWNSHIP 12.45 JOBSTOWN / EMASONDEZA ROUTE. FROM KWADANISA STOP JOBSTOWN, TURN RIGHT ON ROAD D1335, VIA ZUKA TRUST FARM, TURN LEFT JOBSTOWN SCHOOL AND ISIKHALISEZWE S. PRIMARY SCHOOL, PROCEED ACROSS THEKU RIVER, VIA MASKRAAL PROCEED STRAIGHT, ENTER SECTION MADADENI, TURN RIGHT AT ISCOR HOSTEL, VIA ISCOR HOSTEL (INGQAYI HOSTEL) PROCEED STRAIGHT TURN LEFT AT EMATSHENI AMHLOPHE, TURN RIGHT AT CORNER HOUSE KWAMDLALOSE PROCEED STRAIGHT TURN LEFT SHOPRITE CHECKERS ENTER CHECKERS APPROVED TAXI RANK OFF-LOAD AND RETURN WITH SAME ROUTE TO MASONDEZA. ALTERNAIVE ROUTE FROM KWAMDLALOSE CORNER HOUSE PROCEED STRAIGHT VIA CHECKERS SHOPPING CENTER, VIA SECTION 3 CLINIC, TURN RIGHT AT ROAD INTERSECTION PROCEED STRAIGHT VIA KWASIBALI TURN LEFT AT METHODIST CHURCH PROCEED STRAIGHT VIA SECTION 1 TAXI RANK VIA EKHUZANI, VIA EMBONGOLWENI, VIA BP GARAGE, VIA IKHWEZI SECTION, VIA MADADENI POLICE STATION AT THE ROBOT TURN LEFT PROCEED STRAIGHT ENTER MAGISTRATE AND WELFARE OFFICE PARKING AND LOAD / OFFLOAD. RETURN THE SAME ROUTE TO MADADENI CHECKERS.

		transport Department: Transport Province of KwaZulu-Natal	GAZETTE LGKZNG19-2018- AUG
12.46	SIBHASH	A (KILBARCHAN).	REGION: ALL
	FROM NE	EWCASTLE TAXI RANK, TURN LEFT INTO TERMINUS STREET, TURN I TURN LEFT AT KIRKLAND STREET, AND TURN RIGHT AT ALLEN STR	
	ALTERNA	ATIVE.	
	STREET, ALLEN ST RETURN RETURN RETURN STRAIGH	EWCASTLE TAXI RANK, TURN RIGHT AT TERMINUS STREET, TURN L TURN LEFT AT HOSPITAL VIA PROVINCIAL HOSPITAL NEWCASTLE F IREET, PROCEED TURN RIGHT INTON11 LADYSMITH ROAD, TURN RI SAME ROUTE ACROSS N11, LEFT INTO KILBARCHEN VILLAGE, TURN SAME ROUTE TURN LEFT INTO INGAGANE ROAD, TURN LEFT TO KIL SAME ROUTE TURN LEFT, AT BUTHELEZI STREET VIA OLD POWERS IT INTO INGAGANE TOWNSHIP TURN LEFT INTO INGAGANE CLUB INT IE TOWNSHIP OFFICE RETURN WITH SAME ROUTE TO MADADENI.	RISON TURN RIGHT INTO GHT TO INDIAN VILLAGE I LEFT AT 4TH AVENUE BARCHEN GOLF CLUB TATION. PROCEED
	ALTERNA	ATIVE.	
	VOORTRI SUTHERL HOSPITA LEFT ENT KARBOCH ENTER VI TO NEWC	FROM NEWCASTLE TAXI RANK PROCEED ACROSS TERMINUS STREE EKKER STREET, TURN RIGHT AT KIRKLAND STREET, PROCEED STR AND STREET VIA PICK N PAY SHOPPING CENTER VIA TECHNIKON S L STREET PROCEED STRAIGHT TURN RIGHT ALLEN STREET VIA AR TER N11 TURN RIGHT INTO P483 ROAD TO MADADENI, OSIZWENI AN HEM VIA KARBOCHEM PROCEED STRAIGHT VIA ROY POINT CEMETE EZIBUHLE SETTLEMENT (KNOWN AS EMPONGPONGWENI) RETURN CASTLE APPROVED TAXI RANK. ALTERNATIVE TO ROUTE 11TURN RI URN AND TURN LEFT TO VEZIBUHLE.	AIGHT TURN LEFT AT GA. TURN LEFT AT BOR PARK SUBURB, TURN D UTRECHT, TURN RIGHT RY, PROCEED STRAIGHT WITH THE SAME ROUTE
12.47		ADADENI SHOPRITE SHOPPING CENTRE TO ALL SECTIONS WITHIN N D DROP TO AND FROM AND TURN TO MADADENI SHOPRITE SHOPPI	
12.48	-	ADADENI TAXI OWNERS RANK TO POINT WITHIN THE PROVINCE OF NG UP OR SETTING DOWN OF PASSENGERS EN ROUTE.	KZN ONLY.
12.49	LEFT ENT PROCEEL CHURCH. HOUSES TURN RIC PROCEEL HOSPITA SCHOOL, MADODA TURN LEI BLAAUBC PROCEEL AT KWAM PROCEEL OFFICE ((KWAMBH MATSHEI DEPOT. C SHOPPIN STATION	ADADENI TO OSIZWENI TOWNSHIP FROM MAGISTRATE OFFICE, MAL TER ROAD BETWEEN SECTION 2 AND MUNICIPALITY OFFICES. TURN D STRAIGHT VIA IMBONGOLWENI CHURCH, VIA KHUZANI SHOPPING . SECTIONS 1 PROCEED STRAIGHT AT FOUR WAY STOP ON ROAD B AND SECTION 3 TURN RIGHT AT KWAMABOYA. VIA EHASHINI STOP. GHT AT CHECKERS SHOPPING CENTER VIA CLINIC SECTION 3, TURN D VIA MADADENI LIBRARY, VIA BEER WHOLESALE DEPORT, VIA MAZ D STRAIGHT, AT ZENZELE SHOPPING CENTER, TURN RIGHT AND TU L ROAD BETWEEN SECTION 6 AND MADADENI HOSPITAL, TURN LEF , TURN RIGHT AT ROAD INTERSECTION (ROAD BETWEEN SECTION 6 SHOPPING ENTERPRISE, TURN RIGHT AT MADADENI BREWERY VIA FT AT THE ROBOT ENTER ROAD TO OSIZWENI AND UTRECHT VIA NI DSCH AREA, TURN RIGHT AT EMPANGENI, TURN LEFT ENTER OSIZW D STRAIGHT VIA QHUBIMFUNDO S. P. SCHOOL AND VIA XOLANI HIGH MASHU STOP. TURN LEFT AT MPHAZIMA RESTAURANT AND HLANGA D STRAIGHT, TURN RIGHT AT ROAD INTERSECTION VIA OSIZWENI B OSIZWENI) AND S.A.P.S. STATION, TURN LEFT PROCEED STRAIGHT IOKO (SAND SUPPLY DEPORT) VIA LONG HOMES HOUSING, TURN RI KETSHENI SECTION, VIA KWA BOB SHOPPING CENTRE, AND MASKO DN THE THIRD ROAD FROM KHUZANI SHOPPING CENTRE, TURN RIG IG CENTER, TURN RIGHT AT KWA VILAKAZI CORNER HOUSE, VIA 5 S OSIZWENI, AND TURN RIGHT AT KWA VILAKAZI CORNER HOUSE, VIA 5 S OSIZWENI, AND TURN RIGHT AT T.V. LIQUOR STORE. PROCEED STRI JRAL AREA) VIA MILLENNIUM CASH STORE. EMPOMPINI RETURN SA IP.	I RIGHT AT BP GARAGE CENTRE VIA METHODIST ETWEEN RIVERSIDE VIA ST HOHN CHURCH, I LEFT AT CLINIC, AND IBUYE TESTING STATION. RN LEFT VIA MADADENI T AT AMAZULU HIGH AND SECTION7), VIA MOYOMUHLE TAXI RANK, NE MILE STOP, VIA ENI TOWNSHIP (SOUTH), SCHOOL. TURN RIGHT NANI SHOPPING CENTRE, USINESS ARE, VIA POST TO TOP TANK, TURN LEFT GHT AT PHASINI, TURN LEFT AT HT VIA KWAMAKHANYA TAR CENTRE AND FIRE RAIGHT VIA KAKALASPAN
12.50	TURN LEI GRAVEL I	EWCASTLE TAXI RANK EXIT WITH VORTREKKER AND TURN LEFT 34 FT TO 31 ALLEN STREET AND TURN LEFT TO MEMEL ROAD R34 AND ROAD R722 AND TURN RIGHT R N5 AND TURN RIGHT TO MAPOI STR A TAXI RANK AND RETURN USING THE SAME ROUTE.	TURN LEFT ON THE

		transport Department: Transport Province of KwaZulu-Natal	GAZETTE LGKZNG19-2018- AUG REGION: ALL
12.51	NQUTHU	TO LADYSMITH	
	THROUGI PROCEEI ROBOT, 1	QUTHU TAXI RANK, INTO AND ALONG P36/1 (R68), LEFT INTO R33 T H DUNDEE ALONG VICTORIA STREET, INTO KAREL LANDMAN STR D ALONG R68, BYPASSING GLENCOE, LEFT INTO ALONG N11-2 TO FURN LEFT INTO ILLING ROAD, AND PROCEEDS TO ILLING ROAD T HE FORWARDS ROUTE IN REVERSE	EET, JOINING R68 AND LADYSMITH. AT THE FIRST
12.52	MADADE	NI TO NEWCASTLE MALL.	
	TRADING TO MP1 S STREET, RIGHT TC PASSENG BUTHELE BHAMBAT STATION, P483, PAS	ADADENI TOWNSHIP IN SECTION 7 ALONG BHUNGANE ROAD PROG STORE, AND RETURN ALONG BHUNGANE STREET, RIGHT TO MP STREET, PICK AND DROP, LEFT TO UNNAMED STREET, PICK UP PA PICK UP PASSENGERS, RIGHT TO MAD 9 (NKOSI MMJ NGUBANE), O UNNAMED STREET PICK UP PASSENGERS, RIGHT TO UNNAMED SERS, LEFT TO MR15 STREET, PICK UP PASSENGERS, RIGHT TO A SZI ROAD, LEFT TO PRINCE SHINGANGE ROAD, PICK UP PASSENG THA ROAD, LEFT TO DR. F MDLALOSE STREET, LEFT TO AMAJUBA , PASS AMAJUBA DISTRICT MUNICIPALITY OFFICES, RIGHT TO DR. SS KWAMATHUKUZA, PICK AND DROP, LEFT TO N11, RIGHT TO ALI LEFT TO NEWCASFLE MALL RAXI RANK AND RETURN ON THE SAM	1, PICK AND DROP, RIGHT SSENGERS, RIGHT TO MM1 PICK UP PASSENGERS, STREET, PICK UP PARINCE MANGOSUTHU ERS, RIGHT TO NKOSI ROAD, PASS BP PETROL MANDELA ROAD, RIGHT TO LEN STREET, LEFT TO OAK

			transport Department: Transport		L	GAZETTE GKZNG19-2018- AUG	
	- SUKUM	E SAUR	Province of KwaZulu-Natal		F	REGION: ALL	
1)	Ар	plication N	lumber: APP0102249	2)	Gazette Number: LGK	ZNG19-2018-AUG	
3)) Applicant: DK NGWENYA ID NO. 6702070615088 Association: ZAMOKUHLE TAXI ASSOCIATION (PAULPIETERS)		4)	Applicant Address: PO BOX 764 PAULPIETERSBURG KWA ZULU NATAL 3180			
5) Existing Licence Holder: NOT APPLICABLE ID NO. NOT APPLICABLE				6)	Existing Licence Holder Address: NOT APPLICABLE		
7)	Тур	ype of application: NEW OPERATING LICENCE			Operating Licence Nu	mber: LKNKZN0131490	
9)	Veł	hicle Type	: MINIBUS	10)	1 X 15 (SEATED) + 0 (STANDING)	
11)	Reg	gion: UTH	UKELA				
12.1		1.					
		BHADENI	TO APPROVED TAXI RANK IN PAULPIETTI	ERSBI	JRG		
From Piensrand Road P271, turn left into High Street, turn left into Kruger Street into the Taxi Rank, pick passengers. ALTERNATIVE ROUTE From Piensrand Road P271,turn left to join R33,straight to Mark Street,turn left into Joubert Street,turn ri Kerk Street,turn right into the Taxi Rank at Kruger Street,drop and pick passengers.							
12.2		5. From Mdw	adlaza into Piensrand P271,turn left to join R3	3,strai	ght into Mark Street turn	into Joubert	
12.3		2. FROM APPROVED TAXI RANK AT BILANYONI TO APPROVED TAXI RANK IN PAULPIETTERSBURG				PIETTERSBURG	
		From Piensrand Road P271, via Ngwanya, turn left to joinR33, straight into Mark Street, turn left into High Street, turn left into Kruger Street right into Taxi Rank, pick and drop passengers					
12.4		3. FROM APPROVED TAXI RANK AT DUMBE LOCATION TO APPROVED TAXI RANK IN PAULPIETTERSBURG					
			be Location turn right to join R33, straight into nt into the Taxi Rank, pick and drop passenger		Street, turn left into High	Street, turn left into Kruger	
12.5 4. FROM APPROVED TAXI RANK AT NKEMBENI TO APPROVED		ED TAXI RANK IN PAUL	PIETTERSBURG				
From Piensrand Road P271 turn left to join Paulpiettersburg from Tholakele join Piensrand Road P27 join R33, straight into Mark Street, turn into High Street, turn left into Kruger Street, right into the Taxi I and pick passengers							
		Alternative	Route				
	From Piensrand Road P271, turn left to join R33, strai Kerk Street, turn right into the Taxi Rank, pick and dro					ert Street, turn right into	

		transport Department: Transport Province of KwaZulu-Natal		GAZETTE LGKZNG19-2018- AUG REGION: ALL	
12.6	7. FROM APPROVED TAXI RANK AT LONGRIDGE TO APPROVED TAXI RANK IN PAULPIETTERSBURG From Longridge turn left to join R33, straight to Paulpiettersburg, turn left to High Street, turn right into Kruger Street, straight into the rank, drop and pick passengers				
12.7	8. FROM APPROVED TAXI RANK AT LUJOJWANA TO APPROVED TAXI RANK IN PAULPIETTERSBURG From Lujojwana, Piensrand Road P271, turn left to join R33, straight into Mark Street, turn left into Joubert Street, turn right into the Taxi Rank, drop and pick passengers				
12.8	From Man	-		RANK IN PAULPIETTERSBURG Mark Street, turn into Joubert Street,	
12.9	From Oph	uzane, join Piensrand Road P27	JZANE TO APPROVE DTAXI RAN 1, turn left to join R33, straight into into the Taxi Rank, drop and pick j	Mark Street, turn into Joubert	
12.10	Join Piens	-	AKELE TO PAULPIETERSBURG R33 straight into Mark Street, turn passengers	left into High Street, turn left into	
12.11	From Uub			IK IN PAULPIETTERSBURG o High Street, turn right into Kruger	
12.12	From Klen		PSLUST TO APPROVED TAXI RA ght to Pualpiettersburg, turn left to I passengers		
12.13	From Lune		NK AT LUNERBURG TO APPROVED TAXI IN PAULPIETTERSBURG eet, turn right to Middle Street, turn left straight to Kruger Street, straight into the		
12.14	From Luth			I RANK IN PAULPIETTERSBURG	

		transport Department: Transport Province of KwaZulu-Natal		GAZETTE LGKZNG19-2018- AUG REGION: ALL
12.15	From Paul High Stree Madadeni	t, join R33, straight on with R33, tur	reet, turn right to Joubert Street, turn rig n right to R34, pass Osizweni, and drop Voortrekker Street, turn left with Kerk S	passengers, pass
12.16	From Paul turn left to and drop p R33 into C through to Plaza, into	High Street to join R33, pass Stilwa assengers, pass Tugela Ferry Taxi okey Street, straight into the rank a New Hanover and drop passengers N3, straight to Durban pass N3 or l	reet to Durban, turn right to Joubert Str ter, straight into R33 to Dundee, turn rig Rank and drop passengers, pass Cole nd drop passengers pass Colenso Stre a, pass Pietermaritzburg and drop pass M4 and R102, pass North Coast, straig	ght into R33, pass Pomeroy nso Road into R74, turn left et into R74, turn left R33, engers, pass Marianhill Toll nt to Alice Street, turn left to
12.17	18.PAULP From Paul into R33, F and drop p Sluiten Str left into Oc into Schee passenger from Kingr N17 from I pass Devo Street and into the R2 to Bolton F from Beno to Boksbui Street to O turn right t Harron Ro	IETTERSBURG TO JOHANNESBU piettersburg Taxi Rank turn right to Piet Retief Taxi Rank and drop pass bassengers, N2 from Ermelo, turn rig eet, turn left into Joubert Street, righ osthuizen Street, right into Bethal at pers Street, right into Danwal Street s, go straight with Voortrekker Street oss Taxi Rank use the main road an Leandra use Norda Street and go st n, from Springs using the Ermelo R then go straight to Benoni using the 23 using the Heidelberg Road, right Road, turn to Liverpool Road, turn le ni Taxi Rank, turn right to Burmingh g Taxi Rank and drop passengers, iermiston Taxi Rank, drop and pick to Jack Street, left into the M2 to Joh	Kruger Street, turn left to Joubert Stree engers, turn to N2 from R33, pass Kerk to Border Street, turn left into Wedg to the Ennis Street, pass Ermelo Taxi R Road N17, from Bethal Taxi Rank and t, turn right and take the N17 to Trichar tand using the N17 go to Kingross Tax to go straight to Leandra Taxi Rank and go straight to Leandra Taxi Rank and raight to Springs Taxi Rank and drop p oad, go straight to the R29, turn right w e R29, turn left to Main Reef Road, turn at the M56 Lancaster Road, turn right to ft to Luton Road to Benoni Taxi Rank, of am Road, left to the M56, Lincoln Road turn right to Rondebult Road M46 to Ge passengers, from Germiston Taxi Rank annesburg, go straight on the M2 to Jo into Charles Street, turn right into End	t, turn right to Mark Street, Street, Piet Retief to Ermelo e Wood Lane, turn right into tank and drop passengers, drop passengers, go straight d, from Trichard and drop i Rank and drop passengers, d drop passengers using the assengers with the R29 and ith R29, into Paul Kruger right to Main Reef Road, left to Dagerham Road, turn left drop and pick passengers, l, left into Commission Street ermiston turn right to Railway s, go straight, Rand Road, hannesburg and turn left into

		transport Department: Transport Province of KwaZulu-Natal	GAZET LGKZNG19-201 AUG REGION: ALL			
12.18	CONDITI	ONS/RESTRICTIONS				
	1.Passen Bus Stops	gers may be picked up and/or set down only at s.	designated Taxi Rank or Taxi Stop, which sha	ll exclude		
	2.Entry or ranking on private property is not permitted without permission of the Landlord, a copy of which i supplied to the Board before issue operating license.					
	3.Without having entered into an agreement with other operators on a common route, as contemplated by se 88 (2) (B) of Act 22 of 2000, the picking up or setting down of passengers on such route is not permitted. A c of such agreement must be supplied to the Board.					
	4.At ranks, whether on -street or off-street, only the taxis that can be accommodated in the demarcated area ma occupy the rank, excess vehicles must hold elsewhere at designated holding areas.					
5.Rank permits or letters of authority must be produced in respect of all ranks in municipal arrears, in p major towns and cities.				articular		
	6.The allocation of any route or portion of a route is subject to the condition that it has been approved and allocated in good faith and that such route will be invalid should it transpire that the route or portion there has caused conflict due to it having been approved based on incorrect or false information supplied to the or as a result of an error. In such instance the operating license must be returned to the Board for correct					
	7.The veh	nicle must be covered by motor vehicle insuranc	e as well as personal liability insurance.			
12.19	6. VRYHE From Tax Vryheid.	EID i Rank Paulpietersburg to Vryheid straight to Na	atal Spar turn right into R33 right into Taxi rank	c in		

	Depar Trans	nsport tment: port ace of KwaZulu-Natal		GAZETTE LGKZNG19-2018- AUG
1)	Application Number	· ADD0102251		REGION: ALL Gazette Number: LGKZNG19-2018-AUG
3)	Application Number Applicant: SM KHAL		2) 4)	Applicant Address:
-,	ID NO. 64102304520		-,	P O BOX 229 PAULPIETERSBURG KWAZULU NATAL 3180
5)	Existing Licence Ho ID NO. NOT APPLIC	Ider: NOT APPLICABLE ABLE	6)	Existing Licence Holder Address: NOT APPLICABLE
7)	Type of application:	NEW OPERATING LICENCE	8)	Operating Licence Number: LGKZN0303000865
9)	Vehicle Type: MINIE	US	10)	1 X 15 (SEATED) + 0 (STANDING)
11) 12.1	Region: UTHUKELA	TERSBURG TO NEWCASTLE		
12.2	RIGHT TO R34, F STRAIGHT WITH ALLEN STREET,	ASS OSIZWENI, AND DROP PA VOORTREKKER STREET, TUR	SSENGER	IOIN R33, STRAIGHT ON WITH R33, TURN S, PASS MADADENI AND DROP PASSENGERS, TH KERK STREET AND TURN RIGHT WITH DROP AND PICK PASSENGERS.
12.3	STREET, TURN F TURN TO N2 FROM FROM ERMELO, RIGHT INTO SLU ERMELO TAXI R AT ROAD N17, F STREET, RIGHT TRICHARD AND GO TO KINGRO ROAD AND GO S LEANDRA USE N WITH THE R29 A R29, TURN RIGH THE R29, TURN USING THE HEID ROAD, TURN LE BENONI TAXI RA BURMINGHAM R BOKSBURG TAXI GERMISTON TU PASSENGERS, F STREET, LEFT IN TURN LEFT INTO TURN RIGHT INTO DROP AND PICK	RIGHT TO MARK STREET, INTO DM R33, PASS KERK STREET, F TURN RIGHT TO BORDER STR ITEN STREET, TURN LEFT INTO ANK AND DROP PASSENGERS, ROM BETHAL TAXI RANK AND D INTO DANWAL STREET, TURN DROP PASSENGERS, GO STRA SS TAXI RANK AND DROP PASS STRAIGHT TO LEANDRA TAXI R IORDA STREET AND GO STRAI ND PASS DEVON, FROM SPRIN T WITH R29, INTO PAUL KRUGI LEFT TO MAIN REEF ROAD, TU DELBERG ROAD, RIGHT AT THE FT TO BOLTON ROAD, TURN TO NK, DROP AND PICK PASSENGE RN RIGHT TO THE M56, LINCCO I RANK AND DROP PASSENGE RN RIGHT TO RAILWAY STREE ROM GERMISTON TAXI RANK, ITO THE M2 TO JOHANNESBUF D HARRON ROAD USING THE M TO END STREET, FROM END ST PASSENGERS. JTHU INTO PIENSRANS ROAD	R33, PIET PIET RETIE EET, TURN O JOUBER LEFT INTO DROP PAS RIGHT ANI AIGHT WITH SENGERS, ANK AND I GHT TO SF IGS USING ER STREE RN RIGHT C LIVERPO DLN ROAD, RS, TURN T TO GERM GO STRAI RG, GO STI I31 OFF RA REET GO	KRUGER STREET, TURN LEFT TO JOUBERT RETIEF TAXI RANK AND DROP PASSENGERS, F TO ERMELO AND DROP PASSENGERS, N2 N LEFT INTO WEDGE WOOD LANE, TURN T STREET, RIGHT INTO ENNIS STREET, PASS O OOSTHUIZEN STREET, RIGHT INTO BETHAL SENGERS, GO STRAIGHT INTO SCHEEPERS D TAKE THE N17 TO TRICHARD, FROM H VOORTREKKER STREETAND USING THE N17 FROM KINGROSS TAXI RANK USE THE MAIN DROP PASSENGERS USING THE N17 FROM PRINGS TAXI RANK AND DROP PASSENGERS THE ERMELO ROAD, GO STRAIGHT TO THE T AND THEN GO STRAIGHT TO BENONI USING TO MAIN REEF ROAD, LEFT INTO THE R23 CASTER ROAD, TURN RIGHT TO DAGERHAM OOL ROAD, TURN LEFT TO LUTON ROAD TO M BENONI TAXI RANK, DROP AND PICK GHT, RAND ROAD, TURN RIGHT TO JACK RAIGHT ON THE M2 TO JOHANNESBURG AND MP, TURN LEFT INTO CHARLES STREET, STRAIGHT TO NOORD AND CLAIM TAXI RANK, N LEFT TO R33, STRAIGHT INTO MARK TO TAXI RANK, DROP AND PICK PASSENGERS
12.4	FROM APPROVE STRAIGHT INTO	D TAXI RANK IN THOLAKELE,	JOIN PIEN	SRAND ROAD P271, TURN LEFT TO JOIN R33 TREET, TURN LEFT INTO KRUGER STREET,
12.5	PAULPIETERSBI	JRG TO VRYHEID		AIGHT TO NATAL SPAR, TURN RIGHT INTO R33,

		transport Department: Transport Province of KwaZulu-Natal		GAZETTE LGKZNG19-2018- AUG REGION: ALL
1)	Application I	Number: APP0102253	2)	Gazette Number: LGKZNG19-2018-AUG
3)	ID NO. 89092	SIKHAKHANE 76243080 NOT AVAILABLE	4)	Applicant Address: PO BOX353 GREYTOWN 3250
5)	Existing Lice ID NO. NOT /	nce Holder: NOT APPLICABLE APPLICABLE	6)	Existing Licence Holder Address: NOT APPLICABLE
7)	Type of appl	ication: NEW OPERATING LICENCE	8)	Operating Licence Number: NOTAVAILABLE
9)	Vehicle Type	: OTHER	10)	1 X 15 (SEATED) + 0 (STANDING)
11)	Region: UMC	GUNGUNDLOVU		
12.	FROM HC SCHOOL, CRECHE. GREYTO TO USE Y	PHOLANATHI STATION, NEXT TO BUHL I THEN CONTINUE WITH MY JOURNEY WN, I START TO DROP OFF AT DURBAN ORK STREET TO DROP OFF AT GREYTO TO DROP OFF AT GREYTOWN JUNIOR S	ALA PRI AND REA STREET OWN PR	T TO PICK LEARNERS AT MHLANGEZULU HIGH MARY SCHOOL, NOMAGAGA STORE AND AT ACH R33 DUNDEE ROAD WHICH LEADS TO R74 AT GREYTOWN SECONDARY AND I CONTINUE IMARY. THEN I DRIVE TO VOORTREKKER THE LAST DROP OFF IS AT GORDWALL AT

		transport Department: Transport Province of KwaZulu-Natal		GAZETTE LGKZNG19-2018- AUG REGION: ALL	
1)	Application N	Number: APP0102264	2)	Gazette Number: LGKZNG19-2018-AUG	
3)	ID NO. 74062	KE SIMELANE 55519086 KLIPRIVER TAXI ASSOCIATION	4)	Applicant Address: P.O BOX 3540 LADYSMITH 3370	
5)	Existing Lice ID NO. 62101	nce Holder: VR KHUMALO 05492085	6)	Existing Licence Holder Address: P.O. BOX 2253 LADYSMITH KWAZULU - NATAL	
7)	Type of appli	cation: NORMAL TRANSFER	8)	3370 Operating Licence Number: LGKZN0303000064	
9)	Vehicle Type	MINIBUS	10)	1 X 15 (SEATED) + 0 (STANDING)	
11)			10)		
12.1					
	NEWCASTLE ROAD ALONG NEWCASTLE ROAD TURN RIGHT INTO HELPMEKAAR ROAD ALONG HELPMEKAAR ROAD TURN RIGHT INTO P323 ROAD ALONG P325 ROAD TURN RIGHT INTO SHAKA STREET IN EZAKHENI TAXI RANK .ROUTE TWO A. INBOUND : FROM EZAKHENI D SECTION BUS TERMINUS STIMELA ROAD ALONG STIMELA ROAD TURN LEFT INTO P333 TURN LEFT INTO EZAKHENI INDUSTRIAL AREA(PIETERS). B. OUTBOUND:USE THE SAME ROUTE AS PER FORWARD ROUTE.				

2			transport Department: Transport Province of KwaZulu-Natal		GAZETTE LGKZNG19-2018- AUG	
					REGION: ALL	
1)	-	-	Number: APP0102266	2)	Gazette Number: LGKZNG19-2018-AUG	
3)	ID As	NO. 58092	NEWTOWN ABC TRANS MINIBUS	4)	Applicant Address: 185 RODGER SISHI WESTVILLE 3629	
5)	Ex ID	tisting Lice NO. 54022	ence Holder: MC XABA 235754085	6)	Existing Licence Holder Address: 25 ARCACIA ROAD PINETOWN KWAZULU-NATAL KWA-ZULU NATAL 3610	
7)	Ту	pe of appl	ication: NORMAL TRANSFER	8)	Operating Licence Number: LKNKZN0124269	
9)	Ve	hicle Type	: NOT AVAILABLE	10)	1 X 13 (SEATED) + 0 (STANDING)	
11) Re	egion: GRE	ATER NORTH			
12	.1		ED ROUTES 1,2,3,4,5 /N ABC TRANS MINIBUS OWNERS ASS	OCIATION	١	
		1. INNER	CIRCLE ROUTES WITHIN NEWTOWN A	,B,&C, SO	OWETO & INANDA GLEBE	
		Newtown ' Market, pr	taxi rank corner of King Bhekuzulu Road a "A", left into King Bhekuzulu Road, turn rig oceed along this road parallel to Soweto, < corner of King Bhekuzulu Road and the r	ht proceed proceed ur	ding along King Bhekuzulu Road, turn left before the ntil intersection with King Bhekuzulu Road, proceed	
	B. From the rank in (1) above, left into King Bhekuzulu Road, proceed turn left Into King Bhekuzulu Road, right into King Bhekuzulu Road, left into unnamed road to Inanda Glebe. Turn left and proceed along an unnamed road until intersection with Soweto Grove, left into Soweto Grove, turn right into King Bhekuzulu Drive, along Sandlwana Drive into Siyaya Road, left into King Bhekuzulu Road, right into Khuphuka Grove, left into Phaphama Avenue, proceed turning left into Phaphama Avenue, turn right into M25					
	C. From the rank corner of King Bhekuzulu Road and the access road to Newtown "A", turn right into King Bhekuzulu Road, right into an access road, left into King Bhekuzulu Road, left into Sandlwana Drive, along Sandlwana Drive, into Siyaya Road, right into King Bhekuzulu Road, left into Sinamuva Drive, right into Somlandela Drive, right into an unnamed road, left into Ithendele Drive, left into Ntuzuma Access Road, right into M25					
		Newtown ' right into N		o Soweto C	ess road to d, into Soweto Grove, right into Senzakahle Walk, Grove, then right into King Bhekuzulu Road, left into	

	transport Department: Transport Province of KwaZulu-Natal	GAZETTE LGKZNG19-2018- AUG REGION: ALL
2.1. Beste	er's Taxi Rank	
King E Road,	Bhékuzulu Road, left into Ithendele Drive, left into Ntuzuma Access right into the on-ramp to the M25, right into Bester's Taxi Rank and	
2.2. Kwam	ashu Cross Roads	
Malandela	Road off-ramp, right into Malandela Road, and proceed turning right into K	
2.3. Kwam	ashu Station	
From any o	of the Inner Circle Routes above into Ithendele Road into:	
	 FROM DESTINA 2.1. Bester From King E Road, return 2.2. Kwam From any Malandela Rank and 2.3. Kwam From any Proceed to 2.3.1. Nya Proceed to 2.3.2. Nya 	Department: Transport Province of KwaZulu-Natal

		transport Department: Transport Province of KwaZulu-Natal	GAZETTE LGKZNG19-2018- AUG REGION: ALL
12.3	ROUTE 3		
	FORWAF ABOVE 1	RD ROUTE: FROM ANY OF THE INNER CIRCLE ROUT O:	Ē
	3. DURBA	N (AND RETURN AS PER ROUTES IN 5)	
	3.1. Old N	orth Coast Road	
	Road into	st Road pass Connaught Bridge into Umgeni Road, alon Soldiers Way, Soldiers Way Taxi Rank into Field Street, Road Taxi Rank.	g Umgeni Leopold Street, Warwick Avenue into
	3.2. Via Sp	paghetti Junction	
		np to Spaghetti Junction along N3, into Old Dutch Road, Road Taxi Rank.	left into Centenary Road and proceed to
	3.3. Via Po	bint	
		geni Road, Argyle Road, Brickhill Road, Point Road, Bay rs Way, right into Queens Street, right into Field Street, I	
		TED FROM PICKING UP OR SETTING DOWN INTERN ORDNANCE ROAD ON FORWARD AND RETURN JO	
12.4			
12.4			
	ROUTE 4 4. PINETC	0WN	
	ramp, righ Crompton	any of the Inner Circle Routes above, into and along the t into the M19, into Shepstone Road, Old Main Road, Es Street, right into Old Main Road, left into Anderson Road og the same route in reverse.	com Road, Shepstone Road, right into
	OR		
	Malcolm R Road, into	ain Road, into Richmond Road, into Trafford Road, Hillcl load, Albert Road, Alexander Road to Westmed and retu Old Main Road, right into Anderson Road and proceed t e in reverse.	rn along Alexander Road, left into Richmond
	1		



transport

Department: Transport **Province of KwaZulu-Natal**



12.5 ROUTE 5

5. RETURN ROUTES: DURBAN TO NEWTOWN A, B &C

5.1. Soldier's Way Taxi Rank

Soldier's Way Taxi Rank, into Field Street, into Albert Street, into Umgeni Road, across Connaught Bridge, into North Coast Road; onto the M25, into Ntuzuma Access Road off-ramp, left into Ntuzuma Access Road and proceed along any of the Inner Circle Routes in reverse.

5.2. Soldier's Way Taxi Rank

From Soldiers Way Taxi Rank, into Field Street, left into Leopold Street, into Canongate Road, into the Western Freeway (N3), onto the N2, along the Kwamashu Highway (M25), into Ntuzuma Access Road off-ramp, left into Ntuzuma Access Road and proceed along any of the Inner Circle Routes in reverse.

5.3. Centenary Road Taxi Rank

From Centenary Road Taxi Rank, into Market Road, left into Alice Street, left into Albert Street, into Umgeni Road, into North Coast Road, into the M25, into Ntuzuma Access Road off-ramp, left into Ntuzuma Access Road, and proceed along any of the Inner Circle Routes in reverse.

5.4. Centenary Road Taxi Rank

From Centenary Taxi Rank, into Market Road, right into Leopold Street, into Canongate Road, into the Western Freeway (N3), into the N2, along the N2, into Kwamashu Highway (M25), into Ntuzuma Access Road off-ramp, left into Ntuzuma Access Road and proceed along any of the Inner Routes in reverse.

			transport Department: Transport Province of KwaZulu-Natal			GAZETTE LGKZNG19-2018- AUG REGION: ALL
1)	Ар	plication N	Number: APP0102268	2)	Gazette Number: LG	KZNG19-2018-AUG
3)	ю	plicant: B NO. 65112 sociation:		4)	Applicant Address: NO 42306 DODOZA A ISIPINGO KWA-ZULU NATAL 4110	AREA
5)			nce Holder: NOT APPLICABLE APPLICABLE	6)	Existing Licence Hol NOT APPLICABLE	der Address:
7)	Ту	pe of appli	cation: NEW OPERATING LICENCE	8)	Operating Licence N LGKZN1103000762	umber:
9)	Ve	hicle Type	: MINIBUS	10)	1 X 15 (SEATED) + 0	(STANDING)
11)	Re	gion: NINC	GIZMU 1			
12.1		TOWARDS OF PASSE NKONKA	PINGO RANK ON JADWAT STREET, RIGHT S MALUKAZI TOWNSHIP. AFTER PASSING ENGERS GOING TO FOLWENI, PASSING E RESERVE, DODOZA RESERVE, FOLWENI THA ROAD, INTO FOLWENI TAXI RANK ANI	MBHC MATSH GARA(KODWENI BRIDGE, D IENI AMHLOPHE, NSI GE, FOLWENI POLICE	ROPPING AND PICKING MBINI, POLICE STATION, STATION, TURN LEFT
12.2		2. FOLWE	NI TO JACOBS.			
		RIGHT M3 CENTRE, AIRPORT, ROAD, TU BLUFF RC ROAD, IN RIGHT IN PROSPEC	LWENI TAXI RANK ON NDABEZITHA ROAD 55, TURN LEFT TO OLD MAIN ROAD, INTO TURN RIGHT TO PROSPECTON ROAD, TU , LEFT INTO INKOSI ALBERT LUTHULI HIGI IRN LEFT LANSDOWNE ROAD, RIGHT LER DAD, TURN RIGHT BLAFOUR ROAD, PROC TO JACOBS ROAD, TURN AROUND AT THE TO QUALITY STREET, LEFT M4 / INKOSI AL CTON ROAD, LEFT OLD MAIN ROAD, RIGH	JEFFE JRN LE HWAY, WICK EED S E M4 IN _BERT	LS ROAD, INTO WILC(FT INTO N2, PASS DU TURN OFF MEREWEI ROAD, LEFT CHAMBE TRAIGHT THEN TURN ITERCHANGE, BACK / LUTHULI HIGHWAY, L	DX ROAD, PÁSS TRADE IRBAN INTERNATIONAL NT, RIGHT DURANTA RLAIN ROAD, LEFT I LEFT INTO TEAKWOOD ALONG BALFOUR ROAD, LEFT N2, RIGHT
12.3		3. FOLWE	NI TO PROSPECTON.			
		PROCEED	APPROVED TAXI RANK IN FOLWENI, PRO O ALONG M35, LEFT INTO OLD MAIN ROAD YOTA COMPANY, TURN LEFT TO THE AVE I ROAD, RIGHT JADWAT STREET, TO AN A), TURI NUE E	N RIGHT JEFFELS RO AST, TURN RIGHT PR	AD, INTO JOYNER ROAD, OSPECTON ROAD, LEFT

		transport Department: Transport Province of KwaZulu-Natal		GAZETTE LGKZNG19-2018- AUG REGION: ALL
1)	Application N	lumber: APP0102269	2)	Gazette Number: LGKZNG19-2018-AUG
3)	Applicant: Do ID NO. 64060 Association:		4)	Applicant Address: 4 PAILMAN DRIVE EASTWOOD 3201
5)	Existing Lice ID NO. NOT A	nce Holder: NOT APPLICABLE APPLICABLE	6)	Existing Licence Holder Address: NOT APPLICABLE
7)	Type of appli	cation: NEW OPERATING LICENCE	8)	Operating Licence Number: LKNKZN0113714
9)	Vehicle Type	: MINIBUS	10)	1 X 15 (SEATED) + 0 (STANDING)
11)	Region: UMG	UNGUNDLOVU		

		transport Department: Transport Province of KwaZulu	Natal		GAZETTE LGKZNG19-2018- AUG REGION: ALL		
12.1	1. EASTW	VOOD (VIA MANNING A	AVENUE)				
		: gin): Eastwood – Starlir ation): Freedom Square					
		tarling, G111 – 53, G11 ² Vasukwana (East), Chu		rling Kingfisher, Chief M	Ihlabunzima (Baynes Drift),		
		ND: jin): Freedom Square T ation): Eastwood – Star					
		ld Market, Langalibalele na (East), Manning, Chie			arling.		
	ALTERNA	TE ROUTINGS					
	INBOUND	:					
					fisher, Chief Mhlabunzima (Bayn u Ndlovu (Loop), Retief, Church.	es	
	A2. Starling, G111- 53, G111 – 74, return G111- 74, G111 – 53, Starling, Kingfisher, Chief Mhlabunzima (Baynes Drift), Sheffield, Birmingham, Chief Mhlabunzima (Baynes Drift), Manning, Jabu Ndlovu (Loop), Boshoff, Church.						
	B1. Starling, G111- 53, G111 – 74, return G111- 74, G111 – 53, Starling, Kingfisher, Chief Mhlabunzima (Baynes Drift), Manning, Chesterfield, return Chesterfield, Manning, Jabu Ndlovu (Loop), Retief, Church.						
	B2. Starling, G111- 53, G111 – 74, return G111- 74, G111 – 53, Starling, Kingfisher, Chief Mhlabunzima (Baynes Drift), Manning, Chesterfield, return Chesterfield, Manning, Jabu Ndlovu (Loop), Boshoff, Church.						
	OUTBOUN	ND:					
	(East), Ma B. Old Mai (East), Ma Starling. C. Old Mai	nning, Chief Mhlabunzir rket, Langalbalele (Long nning, Chesterfield, retu	na (Baynes Drift), Kin market), Murphy, Chi irn Chesterfield, Mani gmarket), Masukwana	gfisher, Starling. urch, Retief, Langalibele ning, Chief Mhlabunzima a (East), Manning, Chie	ele (Longmarket), Masukwana ele (Longmarket), Masukwana a (Baynes Drift), Kingfisher, f Mhlabunzima (Baynes Drift,		

		transport Department: Transport Province of KwaZulu-Natal	GAZETTE LGKZNG19-2018- AUG REGION: ALL					
12.2	2. EASTV	NOOD (VIA OHRTMANN ROAD)						
	INBOUND):						
		gin): Eastwood – Starling Road Terminus (KPR0182) nation): Freedom Square Terminal No.2 – off Church (KPC00	001)					
	(Baynes D	starling, G111 – 53, G111 – 74, return G111 – 74, G111 – 53, Drift), Orthmann, Echo, Masukwana (East), Church.	, Starling, Kingfisher, Chief Mhlabunzima					
	OUTBOU	ND:						
		gin): Freedom Square Terminal No.2 – off Church (KPC0001 nation): Eastwood – Starling Road Terminus (KPC0182)	1)					
	Masukw	0ld Market, Langalibalele (Longmarket), Murphy, Church, vana (East), Echo, Ohrtmann, Manning, Chief nzima (Baynes Drift), Kingfisher, Starling.						
	ALTERNA	ATING ROUTES:						
	A1. Starling, G111 – 53, G111 – 74, Return G111 – 74, G111 – 53, Starling Kingfisher, Chief Mhlabunzima (Baynes Drift), Manning, Ohrtmann, Echo, Masukwana (East), Jabu Ndlovu (Loop), Retief, Church.							
	A2. Starling, G111 – 53, G111 – 74, Return G111 – 74, G111 – 53, Starling Kingfisher, Chief Mhlabunzima (Baynes Drift), Manning, Ohrtmann, Echo, Masukwana (East), Jabu Ndlovu (Loop), Boshoff.							
	B1. Starling, G111 – 53, G111 – 74, Return G111 – 74, G111 – 53, Starling Kingfisher, Chief Mhlabunzima (Baynes Drift), Sheffield, Birmingham, Chief Mhlabunzima (Baynes Drift), Manning, Ohrtmann, Echo, Masukwana (East), Jabu Ndlovu (Loop), Retief, Church							
	B2. Starling, G111 – 53, G111 – 74, Return G111 – 74, G111 – 53, Starling Kingfisher, Chief Mhlabunzima (Baynes Drift), Sheffield, Birmingham, Chief Mhlabunzima (Baynes Drift), Manning, Ohrtmann, Echo, Masukwana (East), Jabu Ndlovu (Loop), Boshoff, Church							
	(Baynes D	ing, G111 – 53, G111 – 74, Return G111 – 74, G111 – 53, Sta Drift), Manning, Chesterfield, return Chesterfiled, Manning, Oh oop), Retief, Church.						
	C2. Starling, G111 – 53, G111 – 74, Return G111 – 74, G111 – 53, Starling Kingfisher, Chief Mhlabunzima (Baynes Drift), Manning, Chesterfield, return Chesterfiled, Manning, Ohrtmann, Echo, Masukwana (East), Jabu Ndlovu (Loop), Boshoff, Church.							
	OUTBOUND:							
	A1. Old Market, Langalibalele (Longmarket), Murphy, Church, Retief, Langalibalele (Longmarket), Masukwana (East), Echo, Ohrtmann, Manning, Chesterfield, return Chesterfield, Manning, Chief Mhlabunzima (Baynes Drift), Kingfisher, Starling.							
	A2. Old M Mhlabunz	/larket, Langalibalele (Longmarket), Murphy, Church, Retief, L ima (Baynes Drift), Birmingham, Sheffield, Chief Mhlabunzim	Langalibalele Ohrtmann, Manning, Chief na (Baynes Drift), Kingfisher, Starling.					
		TION: DHRTMANN ROAD, ONLY OFF – LOADOF PASSENGERS I GERS ALONG THIS SECTIONOF THE ROUTE IS NOT PER						

		transport Department: Transport Province of KwaZulu-Nata	1	GAZETTE LGKZNG19-2018- AUG REGION: ALL
12.3	3. PANOF	AMA GARDENS:		
	INBOUND	:		
		gin): Essenwood/Navan Bou ation): Freedom Square Terr		
	Mhlabur	ssenwood, return Essenwood izima {Baynes Drift}), return t m, Bhambatha (Greytown).	d, Navan Boulevard (up to Chief Navan Boulevard,	
	ОИТВОИ	ND:		
			nal No.2 – off Church (KPC0001) oulevard Terminus (KPR0171)	
		ld Market, Langalibalele (Lor tha (Greytown), Birmingham,		
	ALTERNA	TING ROUTES:		
	INBOUND	r.		
			van Boulevard (up to Chief Mhlabunzima zima (Baynes Drift) Manning, Masukwan	
			van Boulevard (up to Chief Mhlabunzima cima (Baynes Drift) Manning, Jabu Ndlov	
			van Boulevard (up to Chief Mhlabunzima cima (Baynes Drift) Manning, Jabu Ndlov	
	OUTBOU	ND:		
		larket, Langalibalele (Longma m, Navan Boulevard.	arket), Masukwana (East), Manning, Chi	ief Mhlabunzima (Baynes Drift),
			llele (Longmarket), Masukwana (East), N ima (Baynes Drift), Birmingham, Navan	
		larket, Langalibalele (Longma prift), Birmingham, Navan Bou	arket), Murphy, Church, Masukwana (Ea ulevard.	ast), Manning, Chief Mhlabunzima
			arket), Murphy, Church, Masukwana (Ea ima (Baynes Drift), Birmingham, Navan	

			transport			GAZETTE
2			Department: Transport			LGKZNG19-2018- AUG
	IN SURUA	SALAR SALAR	Province of KwaZulu-Natal			REGION: ALL
1)	Ар	plication N	Number: APP0102278	2)	G	Gazette Number: LGKZNG19-2018-AUG
3)	Ъ	plicant: ID NO. 90070 sociation:		4)	1 V	Applicant Address: 4A NORTHCLIFFE AVENUE VESTVILLE 629
5)		isting Lice NO. 49041	nce Holder: KI MBATHA 05615081	6)	C N K	Existing Licence Holder Address: G 2975 MFUNDISI ROAD ITUZUMA WA-ZULU NATAL 310
7)	Ту	pe of appli	cation: NORMAL TRANSFER	8)		Operating Licence Number: GKZN1402000006
9)	Ve	hicle Type	: MINIBUS	10)) 1	X 13 (SEATED) + 0 (STANDING)
11)	Re	gion: GRE	ATER NORTH			
12.1		BHOOLAS	S TAXI RANK TO PHOENIX PLAZA	۸.		
	.FROM BHOOLAS TAXI RANK TURN LEFT INTO INDUSTRIAL ROAD THEN LEFT AGAIN INTO PHOENIX HIGHWAY PROCEED ALONG AND TURN RIGHT INTO RYDALVALE DRIVE THEN LEFT INTO PARTHENON STREET PICK AND DROP. TURN RIGHT INTO PANDORA STREET THEN TURN LEFT AND DRIVE INTO PHOENIX TAXI RANK OR ALTERNATIVELY, PROCEED ALONG RYDAVALE DRIVE AND TURN LEFT INTO LONGCROFT DRIVE AND LEFT INTO PHOENIX HIGHWAY, LEFT INTO PARTHENON STREET AND LEFT INTO PANDORA STREET DROP OF PASSENGERS THEN TURN LEFT INTO THE PHOENIX TAXI RANK PICK UP PASSENGERS AND RETURN BACK TO BHOOLAS TAXI RANK DOING THE SAMETHING.					
		REVERSE	EROUTE.			
		FROM PH	OENIX TAXI RANK DRIVE BACKW	ARDS USING	THE	SAME FORWARD ROUTE.
		. ALTERNATIVE ROUTE: VIA GOOLAM'S SUPERMARKET AND OHLANGA CASH & CARRY. DRIVE ALONG INDUSTRIAL PARK ROAD, TURN LEFT INTO FERNHAM DRIVE AND LEFT AGAIN INTO GILHAM AVENUE AND DRIVE ALONG AS STATED IN ROUTE 3 ABOVE AND DRIVE BACK ALONG WESTHAM DRIVE THEN LEFT INTO LENHAM DRIVE AND RIGHT INTO NORTHEN DRIVE. THEN LEFT INTO PHOENIX HIGHWAY RIGHT INTO PARTHERNON STREET THEN LEFT INTO PHOENIX PLAZA.				

		transport Department: Transport	LC	GAZETTE GKZNG19-2018- JG
	SUME SUME	Province of KwaZulu-Natal	R	EGION: ALL
12.2	3. BHOO	LAS TAXI RANK TO WHITE HOUSE, PHOENIX.		
	ABERDA	HOOLAS TAXI RANK TURN LEFT INTO PHOENIX RE DRIVE TURN LEFT ALONG ABERDARE DRIV Y. RIGHT INTO STONEBRIDGE DRIVE AND THEN	/E AND FINALLY TURN RIG	
	ALTERNA	ATIVELY,		
	TURN LE RIGHT IN PROCEE MONTGC	LONG PHOENIX HIGHWAY FROM ABERDARE D FT INTO R102.TURN LEFT INTO MARSHALL DRI TO FIELD ROAD, RIGHT INTO SIPHOSETHU DRI D TO JOIN GOLF COURSE DRIVE RIGHT INTO F MERY DRIVE THEN TURN LEFT INTO GOLF CO ND RIGHT INTO HILLHEAD ROAD THEN TURN LE DUSE.	VE, RIGHT INTO BURNSID VE AND THEN LEFT INTO LANDERS DRIVE, TURN A URSE DRIVE THEN LEFT I	E ROAD AND THEN SUGAR MILL WAY. ROUND AT NTO CORNUBIA
	ALTERNA	ATIVE ROUTE:		
	STRAIGH REVERS FROM WI THE STA	HOOLAS TAXI RANK TURN RIGHT INTO INDUST IT AND TURN LEFT INTO R102 THEN DRIVE ALC E ROUTE: HITEHOUSE PROCEED ALONG R102 THEN TUR RTING POINT USING THE SAME FORWARD ROU IS STATED ABOVE IN 4.	NG TO WHITEHOUSE. N RIGHT M25 AND DRIVE	STRAIGHT BACK TO
	FROM BH ABERDAN HIGHWA	LAS TAXI RANK TO WHITE HOUSE, PHOENIX. HOOLAS TAXI RANK TURN LEFT INTO PHOENIX RE DRIVE TURN LEFT ALONG ABERDARE DRIV Y, RIGHT INTO STONEBRIDGE DRIVE AND THEM SHOPPING CENTRE.	/E AND FINALLY TURN RIG	GHT INTO PHOENIX
	ALTERNA	ATIVE ROUTE:		
	STRAIGH	IOOLAS TAXI RANK TURN RIGHT INTO INDUST IT AND TURN LEFT INTO R102 THEN DRIVE ALC E ROUTE:		T INTO M25 PROCEED
	THE STA	HITEHOUSE PROCEED ALONG R102 THEN TUR RTING POINT USING THE SAME FORWARD ROU D ROUTE AS STATED IN 2 ABOVE.		
12.3	4.BHOOL	AS STORE TO VERULAM VIA PHOENIX RESIDEI	NTIAL AREA.	
	LEFT INT PROCEE LEFT INT OR	HOOLAS TAXI RANK TURN LEFT INTO INDUSTRI O PHOENIX HIGHWAY AND PROCEED STRAIGH D UNTIL R102 AND TURN LEFT INTO IT , TURN F O IRELAND STREET AND LEFT INTO VERULAM	IT AND TURN LEFT INTO N RIGHT INTO WICK STREET TAXI RANK.	NORTHEN DRIVE, AND LEFT INTO AND
	FERNHAI	ATIVELY FROM BHOOLAS RANK , TURN LEFT IN M DRIVE AND LEFT AGAIN INTO LEBNHAM DRIV T AGAIN INTO R102 TOWARDS VERULAM , INTO O VERULAM TAXI RANK.	'E , THEN TURN LEFT INT	O NORTHEN DRIVE

		transport Department: Transport Province of KwaZulu-N	atal	L A	GAZETTE LGKZNG19-2018- AUG REGION: ALL
12.4	BHOOLAS	S TAXI RANK TO TONGA	AT VIA VERULAM.		
	DROP PA	SSENGERS TURN LEFT	TURN LEFT INTO INDUSTRIAL PARI INTO PHOENIX HIGHWAY AND DRIV IHEN DRIVE DROP OF PASSENGER	VE STRAIGH	
	TURN LEF LEFT INTO OFF ONLY VERULAW MOSS STI THEN LEF	D NORTHEN DRIVE (PIC 7. TURN RIGHT INTO WI 1 TAXI RANK. FROM VEF REET. PROCEED RIGHT T INTO R102 TOWARDS	YE PICK N' DROP AND LEFT AGAIN IN K & DROP) AND LEFT AGAIN INTO F CK STREET AND LEFT INTO IRELAN RULAM (DROP OFF) TURN LEFT INTO INTO SHALIMAR ROAD THEN RIGH S TONGAAT BECOMING MAIN ROAD NGAAT TAXI RANK LOAD AND BACK	R102 TOWAR ID STREET A O IRELAND S IT INTO VINC . TURN LEFT	RDS VERULAM DROP AND TURN LEFT INTO STREET AND LEFT INTO CENT DICKENS ROAD F INTO MARKET LANE
	2. ALTERN	NATIVE ROUTE TO TON	GAAT VIA VERULAM.		
	ON RAMP RIGHT NC	TO M25.TURN LEFT IN RTHEN DRIVE DROP O	TURN RIGHT INTO INDUSTRIAL PAR TO N2 FREEWAY AND THEN LEFT IN FF ONLY, LEFT OLD MAIN ROAD AN DRWARD ROUTE AS STATED ABOVE	NTO M41/ R1	02 TOWARDS VERULAM
	PROCEEL THROUGH RANK DRO FROM VE PROCEEL R102 TOW	H TO WHITEHOUSE IN P OP OFF AND PROCEED RULAM (DROP OFF) TU) RIGHT INTO SHALIMAI /ARDS TONGAAT BECO	ARK DRIVE THEN TURN LEFT INTO HOENIX AND THEN PROCEED ALON TO TONGAAT LEFT INTO IRELAND RN LEFT INTO IRELAND STREET AN R ROAD THEN RIGHT INTO VINCENT MING MAIN ROAD. TURN LEFT INTO RANK LOAD AND BACK TO BHOOLA	NG R102 TO STREET, IN ID LEFT INTO T DICKENS F D MARKET L	WARDS VERULAM TAXI TO MOSS STREET. O MOSS STREET. ROAD THEN LEFT INTO ANE THEN DRIVE
			N RIGHT INTO MARKET LANE THEN CKWARDS USING THE SAME FORM		
	2.3 ALTE	RNATIVE REVERSE ROU	JTE.		
	RIGHT IN	O WATSON HIGHWAY	N RIGHT INTO MARKET LANE THE L . TURN RIGHT INTO N2 FREEWAY O IT AND JOIN M25 TOWARDS KWAMA USTRIAL PARK ROAD ON THE LEFT	N RAMP. PR ASHU THEN	OCEED ALONG N2

			transport Department: Transport Province of KwaZulu-Natal			GAZETTE LGKZNG19-2018- AUG REGION: ALL
1)	Applicat	tion I	Number: APP0102279	2)	Gazette Number: LG	KZNG19-2018-AUG
3)		8051 tion:	10695083 COMPLEX OF LIMEHILL TAXI	4)	Applicant Address: P.O BOX 184 WASBANK 2920	
5)			ence Holder: NOT APPLICABLE APPLICABLE	6)	Existing Licence Hole NOT APPLICABLE	der Address:
7)	Type of	appl	ication: NEW OPERATING LICENCE	8)	Operating Licence No LGKZN0303000243	umber:
9)	Vehicle	Туре	: MINIBUS	10)	1 X 15 (SEATED) + 0	(STANDING)
11)	Region:	UTH	UKELA			
12.1	-		IVAL TAXI RANK TURN RIGHT AND TURN L GHT INTO POMEROY ROAD, TURN LEFT IN			
12.2	FROM SOMSHOEK INTO NAZARETH, TURN LEFT INTO SPANDIKRON INTO VALLKOP, TURN RIGHT INT LADYSMITH ROAD, TURN LEFT INTO EKUVUKENI, FROM EKUVUKENI TURN RIGHT INTO HELPMEKAA ROAD, TURN LEFT INTO WASBANK ROAD, FROM WASBANK LEFT INTO GLENCOE ROAD, TURN LEFT INTO UITHOEK STREET, TURN LEFT INTO RANK, FROM RANK TURN LEFT INTO DUNDEE ROAD, TURN RIGHT INTO KARALLAND STREET, TURN LEFT INTO VICTORIA TURN LEFT INTO DUNDEE RANK AND RETURN. ALTERNATIVE ROUT FROM SOMSHOEK INTO NAZARETH INTO VALLKOP, TURN LEFT INTO LADYSMITH ROAD TURN LEFT INTO EKUVUKENI, FROM EKUVUKENI TURN RIGHT HELPMEKAAR ROAD, TURN LEFT INTO DUNDEE TAXI FROM WASBANK TURN RIGHT INTO DUNDEE ROAD, INTO VICTORIA, TURN LEFT INTO DUNDEE TAXI RANK.					SHT INTO HELPMEKAAR OE ROAD, TURN LEFT DUNDEE ROAD, TURN DUNDEE RANK AND TH ROAD TURN LEFT LEFT WASBANK ROAD
12.3	INTO	NKL	ASBANK TAXI RANK, TURN LEFT INTO GLEI JZI, TURN LEFT INTO N11 INTO NEWCASTL XI RANK AND RETURN.			
12.4			XI RANK (LOCATION) TURN RIGHT INTO W D TO WASBANK TAXI RANK AND RETURN.	ASBA	NK ROAD, TURN RIGH	IT INTO WASBANK AND
12.5			IVAL TAXI RANK, INTO UITVAL ROAD INTO D RETURN.	HLAT	HI ROAD AND PROCE	ED TO DOUGLAS TAXI
12.6	WAS	BAN	K TO DUNDEE.			
	WAS	BAN	K TAXI RANK, TURN RIGHT INTO P33-1 INT	O P33	2 AND TO DUNDEE TA	AXI RANK AND RETURN.
12.7	.FRO LEFT	M DO	S TO DUNDEE DUGLAS INTO HLATHI, TURN LEFT INTO UI O WASBANK ROAD, TURN RIGHT INTO DUI NDEE TAXI RANK AND RETURN.			
12.8	. FRO LIME VICT ALTE . FRO TURI ROA RANI	DM U HILL ORIA RNA DM U N RIC D, TU K AN	O DUNDEE: ITVAL TAXI RANK TURN LEFT, TURN RIGH , INTO THOLENI, TURN LEFT INTO WASBAN A STREET, TURN LEFT INTO DUNDEE RANK TIVE ROUTE ITVAL TAXI RANK, TURN RIGHT INTO LADY GHT INTO STANFORD ROAD, TURN LEFT IN JRN RIGHT INTO DUNDEE ROAD INTO VICT D RETURN.	NK RC (AND (SMIT ITO TI ORIA	AD, TURN RIGHT INTO RETURN. H ROAD, TURN RIGHT HOLENI ROAD, TURN I STREET, TURN LEFT	D DUNDEE ROAD, INTO INTO STANFORD ROAD, LEFT INTO WASBANK
.2.9			NG UP OR SETTING DOWN OF PASSENGE			

		transport Department: Transport Province of KwaZulu-Natal		GAZETTE LGKZNG19-2018- AUG REGION: ALL
1)	Application I	Number: APP0102290	2)	Gazette Number: LGKZNG19-2018-AUG
	Applicant: K ID NO. 77112 Association: ASSOCIATIO	35547085 OSIZWENI UTRECHT B.TAXI	4)	Applicant Address: P.O BOX 50632 OSIZWENI 2952
	Existing Lice ID NO. 55110	ence Holder: MH MTHIMKHULU 95559085	6)	Existing Licence Holder Address: P O BOX 5673 MADADENI NEWCASTLE KWA-ZULU NATAL 2952
7)	Type of appl	cation: NORMAL TRANSFER	8)	Operating Licence Number: LGKZN0103000234
9)	Vehicle Type	: MINIBUS	10)	1 X 15 (SEATED) + 0 (STANDING)
	Region: AMA			
12.1		WCASTLE TAXI RANK, LEFT KIRKLAN 4 LEFT R33 ONTO R69 RIGHT INTO R		LLEN STREET, LEFT N11, RIGHT MR483, NGOMA TAXI RANK AND RETURN.
12.2	FROM NE	WCASTLE TAXI RANK TURN LEFT INT	O KIRKLAN	ID STREET, TURN RIGHT INTO ALLEN STREET, GHT INTO R34, INTO THE TAXI RANK IN
12.3		WCASTLE TAXI RANK LEFT KIRKLANI O NKANDE ROAD TO NQUTHU TAXI R/		LEN STREET LEFT N11 RIGHT MR483 RIGHT ETURN.
12.4		WCASTLE TAXI RANK, LEFT KIRKLAN T DUMBE TAXI RANK IN PAULPIETER		LLEN LEFT N11 LEFT MR483 RIGHT R34 LEFT D RETURN.
12.5		WCASTLE TAXI RANK, LEFT INTO KIR LEFT TO R33 VRYHEID TAXI RANK AI		GHT ALLEN STREET LEFT MR483 RIGHT R34 N.
12.6		CE STREET LEFT INTO ALBERT STREE		LLEN STREET, RIGHT N11, LEFT N3, LEFT O UMGENI ROAD DURBAN TAXI RANK AND
12.7		WCASTLE TAXI RANK, LEFT KIRKLAN DUNDEE TAXI RANK AND RETURN	D, RIGHT A	LLEN STREET, RIGHT N11, LEFT R621 LEFT
12.8	TO DUND	EE TAXI RANK AND RETURN.		LLEN STREET RIGHT N11 LEFT R621 LEFT R68
12.9	VOORTRI	EKKER STREET TO TERMINAS STREE	T TAXI RAN	
12.10	RETURN.			34, RIGHT TO UTRECHT TAXI RANK AND
12.11	WESSELS STREET,	S STREET, RIGHT INTO HARDWICK ST	REET, LEF	HT INTO MR483, TURN RIGHT INTO ALBERT T INTO HARDING STREET, RIGHT INTO ALLEN PRTREKKER STREET, RIGHT INTO TERMINUS
12.12	2 FROM OS	IZWENI TOP RANK P209 ROAD TO KW	A-MDAKAN	NE TAXI RANK AND RETURN.
12.13	FROM OS	IZWENI TOWNSHIP ALL UNITS TO MA	DADENI TC	WNSHIP ALL SECTIONS AND RETURN.
12.14	NEWCAS	TLE TO DURBAN		
	THEN TU	RNS RIGHT INTO N11 THEN TURNS LE	EFT INTO N	ID THEN TURNS RIGHT INTO ALLEN STREET 3 THEN TURNS LEFT INTO ALICE STREET RIGHT INTO UMGENI ROAD DURBAN TAXI
12.1	5 NEWCAS	TLE TO NONGOMA		
	THEN TU	RNS LEFT INTO N11 THEN TURNS RIG EFT INTO R33 THEN ONTO R69 THEN	HT INTO M	ID THEN TURNS RIGHT INTO ALLEN STREET R483 THEN TURNS RIGHT INTO R34 THEN GHT INTO R618 TO NONGOMA TAXI RANK AND

	transport Department: Transport Province of KwaZulu-Natal	GAZETTE LGKZNG19-2018- AUG REGION: ALL
12.16	NEWCASTLE TO PAULPIETERSBURG	
	FROM NEWCASTLE TAXI RANK TURN LEFT INTO KIRKLAND THEN TURNS RIC TURNS LEFT INTO N11 THEN TURN LEFT INTO MR483 THEN TURN RIGHT INT INTO R33 THEN TURN RIGHT INTO DUMBE TAXI RANK IN PAUL PIETERSBURG	O R34 THEN TURN LEFT
12.17	UTRECHT TO NEWCASTLE	
	FROM UTRECHT TAXI RANK INTO R34 THEN INTO MR483 THEN INTO N11 THE THEN RIGHT INTO VOORTREKKER STREET THEN TO TERMINAS STREET TA	
12.18	NEWCASTLE TO NQUTHU	
	FROM NEWCASTLE TAXI RANK TURN LEFT INTO KIRKLAND THEN TURNS RIC THEN TURNS LEFT INTO N11 THEN TURNS RIGHT INTO MR483 THEN TURNS NKANDE ROAD TO NQUTHU TAXI RANK AND RETURN.	
12.19	NEWCASTLE TO EMPANGENI	
	FROM NEWCASTLE TAXI RANK, TURN LEFT INTO KIRKLAND STREET THEN T STREET THEN TURN LEFT INTO N11 THEN TURN RIGHT INTO MR483 THEN T TO THE TAXI RANK IN EMANGENI AND RETURN.	

		transport Department: Transport Province of KwaZulu-Natal			GAZETTE LGKZNG19-2018- AUG REGION: ALL	
1) A	pplication I	Number: APP0102309	2)	Gazette Number: LG	KZNG19-2018-AUG	
3) A		G HLONGWANA	4)	Applicant Address: PO BOX 11036 UMZINTO 4200		
		ence Holder: NOT APPLICABLE APPLICABLE	6)	Existing Licence Ho NOT APPLICABLE	lder Address:	
7) T	ype of appl	ication: NEW OPERATING LICENCE	8)	Operating Licence N	lumber: NOTAVAILABLE	
9) V	ehicle Type	: MINIBUS	10)	1 X 15 (SEATED) + 0	(STANDING)	
11) R	egion: UGL	J-OGWINI				
12.1		PROVED TAXI RANK IN KENTERTON, RIGH D RETURN ALONG THE FORWARD ROUTE			TO HIGHFLATS TAXI	
12.2	AND KWA UP AND S PROCEEI	PROVED TAXI RANK AT KENTERTON ALOI MHLONGO, TURN INTO D336, PASS THRO ETTING DOWN IS SUBJECT TO CONDITION TO IFAFA GATEAPPROVED TAXI RANK, O D ROUTE IN REVERSE)UGH N 5), F	ENDLINI EBOVU AND PROCEED ALONG D33	ETIYENI (PICK 36, TURN LEFT INTO R612,	
12.3		PROVED TAXI RANK AT KENTERTO ALON(BAO, MPONDO AND SIJAHILI, INTO AND AL				
		IZINTO TAXI RANK RETURN TO R612, RIGH ONG THE FORWARD ROUTE IN REVERSE	IT INT	O R612, AND RETURN	N TO KENTERTON TAXI	
		PROVED TAXI RANK IN KENTERTON D971 ALONG THE FORWARD, ROUTE IN REVER		IT INTO R612 TO UMZ	INTO TAXI RANK AND	
		PROVED TAXI RANK AT KENTERTON ALOI ALONG THE, FORWARD ROUTE IN REVER		91, INTO R612 TO UM	ZINTO TAXI RANK AND	
	RETURN	PROVED TAXI RANK AT KENTERTON ALOI ALONG THE, FORWARD ROUTE IN REVER		07, INTO R612 TO UM	ZINTO TAXI RANK AND	
12.4	KENTERT	ON - DURBAN.				
	2. FROM APPROVED TAXI RANK AT KENTERTON ALONG ANY OF THE ROUTES IN 1 UP TO THE R612 TO UMZINTO TAXI RANK (DROPPING OFF ONLY) AND RETURN TO R612, LEFT INTO THE R102 AND PROCEED TO THE GJ CROOKS HOSPITAL AT SCOTTSBURGH (DROPPING OFF ONLY), PROCEED ALONG R102, LEFT INTO D188, RIGHT INTO N2 AND PROCEED DIRECT TO DURBAN, ALONG THE N2, WHICH BECOMES THE N4 FREEWAY, LEFT INTO MOORE ROAD, RIGHT INTO WARWICK AVENUE AND PROCEED TO RANK 292/4 OFF WARWICK AVENUE AND RETURN ALONG WARWICK AVENUE, RIGHT INTO ALICE STREET, RIGHT INTO MARKET STREET, PROCEED DIRECT INTO THE M4, RETURN ALONG THE FORWARD ROUTE IN REVERSE.					
12.5		KHELE TAXI RANK TO POINT WITHIN THE NG UP OR SETTING DOWN OF PASSENGE				

			transport Department: Transport Province of KwaZulu-Natal		GAZETTE LGKZNG19-2018- AUG REGION: ALL	
1)	An	plication N	Number: APP0102310	2)	Gazette Number: LGKZNG19-2018-AUG	
3)	Ap ID As	plicant: M NO. 54103	S NGWAZI 10563081 ZAMUKUKHANYA TAXI OWNERS	4)	Applicant Address: PO BOX 18021 GAMALAKHE KWA ZULU NATAL	
					4249	
5)			nce Holder: NOT APPLICABLE APPLICABLE	6)	Existing Licence Holder Address: NOT APPLICABLE	
7)	Ту	pe of appli	cation: NEW OPERATING LICENCE	8)	Operating Licence Number: NOTAVAILABLE	
9)	Ve	hicle Type	: MINIBUS	10)	1 X 15 (SEATED) + 0 (STANDING)	
11)	Re	gion: UGL	I-OGWINI			
12.1		-	MOKUKHANYA TAXI RANK TO POINT WITH DOWN OF PASSENGERS EN ROUTE.	THE	PROVINCE OF KZN ONLY. NO PICKING UP OR	
12.2		STREET 1	IEPSTONE TO MBOTSHE FROM PORT SHE FURN RIGHT INTO PORT SHEPSTONE OLD F LOAD AND RETURN ALONG FORWARD F	MAIN	ROAD CR 107 AND PROCEED TO MBOTSHE	
12.3		STREET 1 PASS BHO		MAIN	NE APPROVED TAXI RANK INTO RYDER I ROAD CR 107 PROCEED ALONG R107 AND TO MGANKA. OFF LOAD, LOAD AND RETURN	
12.4						
12.5		FROM ML ORIBI FLA HARDING MURCHIS FROM ML	ATS PICK AND DROP PROCEED TO IDWAL/ ROAD PROCEED TO MARBURG TURN LEF ON (MADAKANE) TO PORT SHEPSTONE	a mill =t to 1ain f	HARDING ROAD THEN LEFT INTO D1098 INTO	
	FROM MURCHISON TAXI RANK TURN RIGHT INTO MAIN HARDING ROAD THEN LEFT INTO D1098 INTO MADAKANE AREA PICK AND DROP ALONG THE WAY AND RETURN BACK INTO HARDING MAIN ROAD TURN RIGHT PROCEED INTO MARBURG PICK AND DROP. TURN LEFT INTO NELSON MANDELA DRIVE PICK AND DROP ALONG THE WAY TURN RIGHT INTO RYDER STREET ANOTHER RIGHT INTO DENNIS SHEPSTONE ROAD LEFT INTO CORNER STREET PROCEED AND TURN RIGHT INTO BAZLEY CROSS R102 AND TURN LEFT INTO SINCLAIR ROAD PICK AND DROP INTO ORIBI PLAZA THEN PROCEED INTO AIKEN STREET TURN LEFT ON NELSON MANDELA DRIVE THEN RIGHT IN RYDER STREET PROCEED INTO PORT SHEPSTONE TAXI RANK AND RETURN BACK USING THE SAME ROUTES AS DESCRIBED.					

		transport Department: Transport		GAZETTE LGKZNG19-2018- AUG
12.7		Province of KwaZulu-Natal		REGION: ALL
12.7	FROM ML KWANGW LEFT INTO DRIVE PIO DENNIS S BAZLEY O PROCEEL STREET F AS DESCI	ABE PROCEEDING INTO JES D DAIRY ROAD CROSS P464 CK AND DROP ALONG THE W HEPSTONE ROAD AND LEFT ROSS R102 AND TURN LEFT D INTO AIKEN STREET TURN PROCEED INTO PORT SHEPS RIBED.	LEFT INTO MAIN HARDING ROAD AND T SUS LOCATION PICK AND DROP INTO SA INTO PROTEA ROAD THEN TURN LEFT I /AY TURN RIGHT INTO RYDER STREET A I INTO CORNER STREET PROCEED AND I INTO SINCLAIR ROAD PICK AND DROP LEFT ON NELSON MANDELA DRIVE THE STONE TAXI RANK AND RETURN BACK U	STI ROAD AND TURN NTO NELSON MANDELA ANOTHER RIGHT INTO TURN RIGHT INTO INTO ORIBI PLAZA THEN EN RIGHT INTO RYDER
12.8	MURCHIS	ON TO (MBOTSHA) TO PORT	SHEPSTONE (ALTERNATIVE)	
	PICK AND ROAD PR ALONG TI AND LEFT LEFT INTO TURN LEF SHEPSTO	DROP PROCEED INTO MBC OCEED INTO MARBURG TUF HE WAY TURN RIGHT INTO F INTO CORNER STREET PRO D SINCLAIR ROAD PICK AND T ON NELSON MANDELA DF INE TAXI RANK AND RETURN	LEFT INTO MAIN HARDING ROAD AND T ITSHA PASSING MGANKA AND TURN BA RN LEFT INTO NELSON MANDELA DRIVE RYDER STREET ANOTHER RIGHT INTO D DCEED AND TURN RIGHT INTO BAZLEY DROP INTO ORIBI PLAZA THEN PROCEE RIVE THEN RIGHT INTO RYDER STREET N BACK USING THE SAME ROUTES AS D	CK INTO MAIN HARDING AND PICK AND DROP ENNIS SHEPSTONE ROAD CROSS R102 AND TURN ED INTO AIKEN STREET PROCEED INTO PORT
12.9	MURCHIS HARDING	ROAD DROP ALONG THE W	INTO MAIN HARDING ROAD AND PROCE AY TURN LEFT INTO IZINGOLWENI AND PASSENGER USING THE SAME ROUTES	RIGHT P284 IZINGOLWENI
12.10	MURCHIS	ON TO PORT SHEPSTONE		
	CROSS R ABC, NGV MANDELA RIGHT IN INTO BAZ THEN PRO RYDER S DESCRIB	OADS, NKONKA, KWASTHOL VABE, NYENYEZI, MERLEWC VDRIVE PICK AND DROP ALC TO DENNIS SHEPSTONE RO LEY CROSS R102 AND TURN DCEED INTO AIKEN STREET TREET PORT SHEPSTONE T	LEFT INTO MAIN HARDING ROAD PICK A LE, KING, MASHEMBENI, GANYAZA, NDUI IOD, MARBURG PROCEED ALONG TURN ONG THE WAY TURN RIGHT INTO RYDEF AD AND LEFT INTO CORNER STREET PR I LEFT INTO SINCLAIR ROAD PICK AND D TURN LEFT ON NELSON MANDELA DRIV AXI RANK AND RETURN BACK USING TH	NENI, NOBAMBA, JOJÍ, LEFT INTO NELSON & STREET ANOTHER ROCEED AND TURN RIGHT DROP INTO ORIBI PLAZA /E THEN RIGHT INTO
12.11	MURCHIS	ON (ILLOVO MILLS) TO POR	T SHEPSTONE	
	DROP TU ROAD AN REYNOLE WAY TUR INTO COF SINCLAIR INTO -NEI TAXI RAN	RN LEFT INTO LEFT INTO P4 D TURN RIGHT INTO ALBERS OS STREET AND TURN RIGHT N RIGHT INTO RYDER STRE RNER STREET PROCEED AN ROAD PICK AND DROP INTO SON MANDELA DRIVE THEN K AND RETURN BACK USING	NTO MAIN HARDING ROAD PROCEED IN 64 PROCEED INTO ILLOVO MILLS AND T SVILLE ROAD AND LEFT INTO MEMORIAI I INTO NELSON MANDELA DRIVE PICK A ET ANOTHER RIGHT INTO DENNIS SHEP D TURN RIGHT INTO BAZLEY CROSS R11 O ORIBI PLAZA THEN PROCEED INTO AIM N RIGHT INTO RYDER STREET PROCEED B THE SAME ROUTES AS DESCRIBED.	URN LEFT INTO PELICAN _ ROAD PROCEED INTO ND DROP ALONG THE STONE ROAD AND LEFT 02 AND TURN LEFT INTO KEN STREET TURN LEFT
12.12	MURCHIS	ON (MKHOLOMBE) TO PORT	SHEPSTONE	
	MKHOLOI TURN RIG TURN LEF RYDER S PROCEEL AND DRO DRIVE TH	MBE RETURN BACK INTO CR GHT (UNKNOWN ROAD) BACK T INTO NELSON MANDELA I TREET ANOTHER RIGHT INT O AND TURN RIGHT INTO BA P INTO ORIBI PLAZA THEN P	LEFT INTO MAIN HARDING ROAD AND T COSS MAIN HARDING ROAD INTO PALM F (INTO MAIN HARDING ROAD PROCEED DRIVE PICK AND DROP ALONG THE WAY O DENNIS SHEPSTONE ROAD AND LEFT ZLEY CROSS R102 AND TURN LEFT INTO PROCEED INTO AIKEN STREET TURN LEF EET PROCEED INTO PORT SHEPSTONE DESCRIBED.	ROAD (MERLEWOOD) AND TO PASS MARBURG AND 7 TURN RIGHT INTO 7 INTO CORNER STREET O SINCLAIR ROAD PICK FT ON NELSON MANDELA

	2		transport			GAZETTE
2			Department:			LGKZNG19-2018-
4	CALL DE LA CALL	ME SAUTE	Transport Province of KwaZulu-Natal			AUG
	A			0)	Constant Number 10	REGION: ALL
1)	-	-	Number: APP0102312	2)	Gazette Number: LG	KZNG19-2018-AUG
3)		NO. 54103	S NGWAZI 10563081	4)	Applicant Address: PO BOX 18021	
	-	sociation:	ZAMUKUKHANYA TAXI OWNERS		GAMALAKHE	
	70	SOCIATIO			4249	
5)			nce Holder: NOT APPLICABLE	6)	Existing Licence Hol	der Address:
	U	NO. NOT A	APPLICABLE		NOT APPLICABLE	
	_					
7)	Ту	pe of appli	cation: NEW OPERATING LICENCE	8)	Operating Licence N	umber: NOTAVAILABLE
9)	Ve	hicle Type	: MINIBUS	10)	1 X 15 (SEATED) + 0	(STANDING)
11)	Re	gion: UGU				
12.1			MOKUKHANYA TAXI RANK TO POINT WITH DOWN OF PASSENGERS EN ROUTE.	THE	PROVINCE OF KZN OI	NLY. NO PICKING UP OR
12.2			EPSTONE TO MBOTSHE FROM PORT SHE			
			FURN RIGHT INTO PORT SHEPSTONE OLD F LOAD AND RETURN ALONG FORWARD F			ROCEED TO MBOTSHE
12.3			EPSTONE TO MGANKA: FROM PORT SHEP			
			FURN RIGHT INTO PORT SHEPSTONE OLD DBHOYI TURN LEFT INTO D1014 AND PROC			
			ORWARD ROUTE IN REVERSE.			
12.4	•	MURCHIS	ON (REHOBOTH) TO PORT SHEPSTONE			
			IRCHISON TAXI RANK TURN RIGHT INTO M			
		-	IZER DRIVE PICK AND DROP TO REHOBOT) TO MARBURG AND TURN LEFT INTO NEL			
		WAY TUR	N RIGHT INTO RYDER STREET ANOTHER I	RIGHT	INTO DENNIS SHEPS	STONE ROAD AND LEFT
			RNER STREET PROCEED AND TURN PROC MANDELA DRIVE PICK AND DROP ALONG			
			GHT INTO BAZLEY CROSS R102 AND TURN AZA THEN PROCEED INTO AIKEN STREET			
			TO RYDER STREET PROCEED INTO PORT	SHEP	STONE TAXI RANK AN	ND RETURN BACK USING
12.5	;	-	ON (ORIBI FLATS) TO PORT SHEPSTONE			
			IRCHISON TAXI RANK TURN LEFT INTO MA			IRN I FET INTO P262
		ORIBI FLA	TS PICK AND DROP PROCEED TO IDWALA	A MILL	S AND RETURN AND	TURN LEFT INTO MAIN
40.0			ROAD PROCEED TO MARBURG TURN LEF	тто	NELSON MANDELA D	RIVE.
12.6			ON (MADAKANE) TO PORT SHEPSTONE			
			IRCHISON TAXI RANK TURN RIGHT INTO M NE AREA PICK AND DROP ALONG THE WAY			
			GHT PROCEED INTO MARBURG PICK AND I			
		PICK AND	DROP ALONG THE WAY TURN RIGHT INTO	O RYE	DER STREET ANOTHE	R RIGHT INTO DENNIS
			NE ROAD LEFT INTO CORNER STREET PR) TURN LEFT INTO SINCLAIR ROAD PICK AI			
		AIKEN ST	REET TURN LEFT ON NELSON MANDELA D	RIVE	THEN RIGHT IN RYDE	ER STREET PROCEED
		μιντο ΡΟΕ	RT SHEPSTONE TAXI RANK AND RETURN B	SACK	USING THE SAME RO	UTES AS DESCRIBED.

R		transport Department: Transport		GAZETTE
- CARDONING	ME SAUL	Province of KwaZulu-Natal		AUG REGION: ALL
12.7	MURCHIS	ON (JESUS) TO PORT SHEP	STONE	REGION. ALL
	KWANGW LEFT INTO DRIVE PIO DENNIS S BAZLEY O PROCEED STREET F AS DESCI	ABE PROCEEDING INTO JES D DAIRY ROAD CROSS P464 K AND DROP ALONG THE V HEPSTONE ROAD AND LEF ROSS R102 AND TURN LEF INTO AIKEN STREET TURN ROCEED INTO PORT SHEPS RIBED.	LEFT INTO MAIN HARDING ROAD AND T SUS LOCATION PICK AND DROP INTO S, INTO PROTEA ROAD THEN TURN LEFT VAY TURN RIGHT INTO RYDER STREET I INTO CORNER STREET PROCEED AND I INTO SINCLAIR ROAD PICK AND DROP LEFT ON NELSON MANDELA DRIVE TH STONE TAXI RANK AND RETURN BACK I	ASTI ROAD AND TURN INTO NELSON MANDELA ANOTHER RIGHT INTO D TURN RIGHT INTO INTO ORIBI PLAZA THEN EN RIGHT INTO RYDER
12.8	MURCHIS	ON TO (MBOTSHA) TO PORT	SHEPSTONE (ALTERNATIVE)	
	PICK AND ROAD PR ALONG TI AND LEFT LEFT INTO TURN LEF SHEPSTO	DROP PROCEED INTO MBC DCEED INTO MARBURG TUP HE WAY TURN RIGHT INTO F INTO CORNER STREET PR D SINCLAIR ROAD PICK AND TON NELSON MANDELA DF NE TAXI RANK AND RETURI	LEFT INTO MAIN HARDING ROAD AND T DTSHA PASSING MGANKA AND TURN BA RN LEFT INTO NELSON MANDELA DRIVE RYDER STREET ANOTHER RIGHT INTO D OCEED AND TURN RIGHT INTO BAZLEY DROP INTO ORIBI PLAZA THEN PROCE RIVE THEN RIGHT INTO RYDER STREET N BACK USING THE SAME ROUTES AS D	CK INTO MAIN HARDING AND PICK AND DROP DENNIS SHEPSTONE ROAD CROSS R102 AND TURN ED INTO AIKEN STREET PROCEED INTO PORT
12.9	MURCHIS HARDING	ROAD DROP ALONG THE W	INTO MAIN HARDING ROAD AND PROC AY TURN LEFT INTO IZINGOLWENI AND PASSENGER USING THE SAME ROUTES	RIGHT P284 IZINGOLWENI
12.10	MURCHIS	ON TO PORT SHEPSTONE		
	CROSS R ABC, NGV MANDELA RIGHT IN INTO BAZ THEN PRO RYDER S DESCRIB	DADS, NKONKA, KWASTHOL VABE, NYENYEZI, MERLEWC DRIVE PICK AND DROP ALC DENNIS SHEPSTONE RO LEY CROSS R102 AND TURN DCEED INTO AIKEN STREET FREET PORT SHEPSTONE T	LEFT INTO MAIN HARDING ROAD PICK A LE, KING, MASHEMBENI, GANYAZA, NDU OOD, MARBURG PROCEED ALONG TURN ONG THE WAY TURN RIGHT INTO RYDE AD AND LEFT INTO CORNER STREET PI N LEFT INTO SINCLAIR ROAD PICK AND TURN LEFT ON NELSON MANDELA DRI AXI RANK AND RETURN BACK USING TH	NENI, NOBAMBA, JOJÍ, I LEFT INTO NELSON R STREET ANOTHER ROCEED AND TURN RIGHT DROP INTO ORIBI PLAZA VE THEN RIGHT INTO
12.11	MURCHIS	ON (ILLOVO MILLS) TO POR	T SHEPSTONE	
	DROP TU ROAD AN REYNOLE WAY TUR INTO COF SINCLAIR INTO -NEI TAXI RAN	RN LEFT INTO LEFT INTO P4 D TURN RIGHT INTO ALBER S STREET AND TURN RIGH N RIGHT INTO RYDER STRE NER STREET PROCEED AN ROAD PICK AND DROP INTO SON MANDELA DRIVE THEN K AND RETURN BACK USINO	NTO MAIN HARDING ROAD PROCEED IN 64 PROCEED INTO ILLOVO MILLS AND T SVILLE ROAD AND LEFT INTO MEMORIA T INTO NELSON MANDELA DRIVE PICK A ET ANOTHER RIGHT INTO DENNIS SHEF D TURN RIGHT INTO BAZLEY CROSS R1 O ORIBI PLAZA THEN PROCEED INTO AI N RIGHT INTO RYDER STREET PROCEE G THE SAME ROUTES AS DESCRIBED.	TURN LEFT INTO PELICAN L ROAD PROCEED INTO AND DROP ALONG THE PSTONE ROAD AND LEFT 02 AND TURN LEFT INTO KEN STREET TURN LEFT
12.12	MURCHIS	ON (MKHOLOMBE) TO PORT	SHEPSTONE	
	MKHOLOI TURN RIG TURN LEF RYDER S PROCEEL AND DRO DRIVE TH	/IBE RETURN BACK INTO CF HT (UNKNOWN ROAD) BACH T INTO NELSON MANDELA I REET ANOTHER RIGHT INT AND TURN RIGHT INTO BA P INTO ORIBI PLAZA THEN F	LEFT INTO MAIN HARDING ROAD AND T ROSS MAIN HARDING ROAD INTO PALM & INTO MAIN HARDING ROAD PROCEED DRIVE PICK AND DROP ALONG THE WA O DENNIS SHEPSTONE ROAD AND LEF ZLEY CROSS R102 AND TURN LEFT INTO PROCEED INTO AIKEN STREET TURN LE EET PROCEED INTO PORT SHEPSTONE DESCRIBED.	ROAD (MERLEWOOD) AND TO PASS MARBURG AND Y TURN RIGHT INTO T INTO CORNER STREET O SINCLAIR ROAD PICK FT ON NELSON MANDELA

		transport Department: Transport Province of KwaZulu-Natal		GAZETTE LGKZNG19-2018- AUG REGION: ALL			
1)	Application I	Number: APP0102315	2)	Gazette Number: LGKZNG19-2018-AUG			
3)	Applicant: Al ID NO. 56011 Association:		4)	Applicant Address: PO BOX 514 ANERLEY PORT SHEPSTONE KWA-ZULU NATAL 4230			
5)	Existing Lice ID NO. NOT A	ence Holder: NOT APPLICABLE APPLICABLE	6)	Existing Licence Holder Address: NOT APPLICABLE			
7)	Type of appl	ication: NEW OPERATING LICENCE	8)	Operating Licence Number: LKNKZN0129255			
9)	Vehicle Type	: MINIBUS TAXI	10)	1 X 9-16 (SEATED) + 0 (STANDING)			
11)	Region: UGL	J-OGWINI					
12.1	From Mad Shop,Emc Umtentwe	ROUTE 1 From Madlala Taxi Rank,into D686,pass KwaMhlahlane,Madlala Tribal Court, Denve Zoar,Idomba,Deh's Tuck Shop,Emoyeni Store,KwaHulley and Joko,into P344 into N2 and pass Melville,Sunwich Port,Anerley, Sea Park Umtentweni Golf Course,into Ryder Street and Proceed into Port Shepstone.Offload and return along forwarward route in reserve.					

			transport Department: Transport Province of KwaZulu-Natal			GAZETTE LGKZNG19-2018- AUG REGION: ALL
1)	Ар	plication N	lumber: APP0102324	2)	Gazette Number: LG	KZNG19-2018-AUG
3)	ĪD	NO. 47122 sociation:	A MNGOMA 55270080 UNIVERSITY PARK LONG DISTANCE TAXI	4)	Applicant Address: C341 UMGABABA RC KWAMASHU DURBA KWAZULU NATAL KWA-ZULU NATAL 4360	
5)			nce Holder: NOT APPLICABLE APPLICABLE	6)	Existing Licence Hol NOT APPLICABLE	der Address:
7)	Ту	pe of appli	cation: NEW OPERATING LICENCE	8)	Operating Licence N	umber: LKNKZN0113823
9)	Ve	hicle Type	: MIDIBUS	10)	1 X 22 (SEATED) + 0	(STANDING)
11)	Re	gion: DUR	BAN CENTRAL			
	1 1. DURBAN TO NKANDLA Inbound From University Park Taxi Rank No. 233 in Durban, turn right to Wills Road, turn left to Warwick Avenue, turn left to Cannongate Road, right N3, right to N2 Stanger, off ramp to Dokodweni on R66, turn left to Melmoth on R34, turn to R68 and proceed straight to Nkandla on R226, turn left to P50/3 to Nkandla Taxi Rank Outbound Return to Durban, pass Melmoth, Eshowe, proceed on R66 towards Dokodweni, turn right to R102, pass Mandeni, Stanger, dropping off passengers, back to R66,turn right to N2, turn left P445, right to M4, pass Ballito towards Durban North, go through M4 to Stanger Street into Prince Alfred Street, turn right to Ordinance Road, proceed to Leopold Street, left to Market Road, right into a Service Road behind English Market, right again into Service Road, into University Avenue, turn right into University Park Taxi Rank in Durban					
12.2	2 2. DURBAN TO NQUTHU Inbound From University Park Taxi Rank No. 233 in Durban, turn right to Wills Road, turn left to Warwick Avenue, turn left to Cannongate Road, right N3, right to N2 Stanger, off ramp to Dokodweni on R66, turn left to Melmoth on R34, turn left to R68 to Babanango, proceed to Nqutu, offload at Nqutu Taxi Rank and return to Outbound Return to Durban, pass Melmoth and Eshowe, dropping off passengers, proceed on R66 towards Dokodweni, turn right to R102, pass Mandeni, Stanger, may drop off passengers, back to R66, turn right to N2, proceed and turn left P445, right M4, pass Ballito towards Durban North, go through M4 to Stanger Street into Prince Alfred Street, turn right to Ordinance Road, proceed to Leopold Street, turn left to Market Road, right into a Service Road, behind English Market, right again into a Service Road into University Avenue, turn right into University Park Taxi Rank in Durban					

	transport Department: Transport Province of KwaZulu-Natal	GAZETTE LGKZNG19-2018- AUG REGION: ALL
12.3	3. DURBAN TO ESTCOURT Inbound From University Park Taxi Rank No. 233 in Durban, turn right to Wills Road, turn left to to Cannongate Road, proceed to N3, towards Pietermaritzburg, pass Mooi River Toll I on N3, turn left on Estcourt off ramp South Bound No. 168, turn right pass Midway RT Harding Street, turn left to Alexander Street in Estcourt, turn left to Estcourt Taxi Rank Alternative At Mooi-River turn left to Mooi-River off ramp through off ramp tollgate, turn left and tu R103, pass Engen Garage, offload passengers at Mooi-River, proceed on Old Main R Willowgrange, pass airodrome, turn right on R103 to Estcourt, Lorne Street, Harding S treet, turn left to Estcourt Taxi Rank and return to Durban Outbound From Estcourt Taxi Rank, turn right to Alexander Street, turn right into Harding Street, turn left into Lorne Street, proceed on R103, turn left at Midway on N3, towards Durba can be done, left to M31, Old Main Road, proceed to Pinetown anf offload passengers	Plaza, proceed to Estcourt I on R103 to Lorne Street, and return to Durban Inn right towards Mooi River toad to Estcourt, pass Street, turn left to Alexander turn left into Albert Street, in, pass Howick, dropping
12.4	5. DURBAN TO BERGVILLE: From University Park , left Warwick Avenue join N3, pass Ultra city, turn left R74 pas Bergville, West Street and Bergville Taxi rank.	Winterton straight to

		transport Department: Transport Province of KwaZulu-Natal		GAZETTE LGKZNG19-2018- AUG REGION: ALL
1)	Application N	Number: APP0102329	2)	Gazette Number: LGKZNG19-2018-AUG
3)	Applicant: NI ID NO. 71010 Association:	E NKUMANE 60634085 MADADENI TAXI OWNERS ASSOCIATION	4)	Applicant Address: P.O BOX 7148 SECTION 4 MADADENI 2951
5)	Existing Lice ID NO. 59031	nce Holder: EN NKUMANE 95734082	6)	Existing Licence Holder Address: P.O BOX 7145 SECTION 4 MADADENI 2951
7)		cation: DECEASED TRANSFER AND NEW LICENCE AND CONVERSION	8)	Operating Licence Number: 254647
9)	Vehicle Type	: MINIBUS TAXI	10)	1 X 9-16 (SEATED) + 0 (STANDING)
11)	Region: AMA	JUBA		
12.1	FROM NE	WCASTLE TO VEREENIGING		
	STREET A AND TUR THE GEN TURN LEF THE SAM	AND TURN LEFT TO 31 ALLEN STREET AND N LEFT TO R51 AND TURN RIGHT TO ROAD GHERTZOG STREET TURN RIGHT WITH ST FT TO BEACON FIELD ENTER TO APPROVE) TUR) N3 A TADIC	R STREET AND TURN LEFT TO 34 KIRKLAND N LEFT TO ROAD R34 TURN RIGHT TO R103 ND TURN LEFT R54 TO VEREENIGING ENTER ITY AND TURN LEFT TO UNION STREET AND REENIGING TAXI RANK AND RETURN USING
12.2	FROM NE VOORTRE PROCEEL STRAIGH DUNDEE		STRE TURI	ET, TURN RIGHT ENTER ALLEN STREET, N LEFT TO R621 VIA NDH ENTER PROCEED ENTER LANDMAN STREET TURN LEFT ENTER
12.3	FROM MA ACROSS RIGHT AT PROCEEL RIGHT AT BLOODRI TO VRYH VIA VRYH PROCEEL	TERMINUS STREET INTO VOORTREKKER ALLEN STREET PROCEED STRAIGHT VIA STRAIGHT TURN RIGHT TO P483 ROAD V UTRECHT ROAD INTERSECTION ENTER F VER ENTER R33 ROAD AND R34 PROCEED EID, TURN RIGHT AT CROSS ROADS BEFO EID PROCEED STRAIGHT VIA MELMOTH, T STRAIGHT ON R34 ENTER EMPANGENI M ENTER ?A? TAXI RANK EMPANGENI, RETU	STRE ARBC (IA BL R34 R0) STR) STR INRE EI FURN 1AIN F	AIGHT VIA STILWATER BP GARAGE ON ROAD NTERING VRYHEID PROCEED ON R34 ROAD LEFT AT ENKWALINI NDUNDULU AREA ROAD TURN RIGHT AT BOXER SHOPPING
12.4	FROM NE VOORTRE RIGHT TO	TLE TO LADYSMITH. EWCASTLE APPROVED TAXI RANK PROCE EKKER STREET TURN LEFT AT KIRKLAND S N11 JOIN CRAWCHAW STREET, TURN LE WITH THE SAME ROUTE TO NEWCASTLE.	STREI	ET, TURN RIGHT ENTER ALLEN STREET, TURN
12.5	IMPONDC	/BAHLOKAZI.		
	GURTHEF PROCEEL PROCEEL NCANDU AUCTION CHEMPSF BAHLOKA CHEMSFO	O VIA CALTEX GARAGE (PETROL), VIA RICH COMBINED SCHOOL, TURN LEFT AT CHEM SALE, TURN RIGHT TO ROAD D502 TO EK FORD ROAD, PROCEED STRAIGHT. AT CHE ZI HIGH SCHOOL. RETURN WITH THE SAM	STREE FER B HVIEW ISFOF USEN EMPS EMPS IE RO SAME	ET, VIA PICK N PAY SHOPPING CENTRE, OUNDARY STREET AT LENOXTON TOWNSHIP, / CIVIC HALL, VIA BABS SCRAP YARD, VIA RD ROAD, VIA FARMERS ASSOCIATION I YOUTH DEVELOPMENT CENTRE, ENTER FORD DAM, TURN RIGHT INTO ROAD R621 TO AD R621 FROM HAIGH SCHOOL VIA ROUTE FROM GIJIMA SCHOOL R621, TURN

	transport Department: Transport	GAZETTE LGKZNG19-2018- AUG
- Colored	Province of KwaZulu-Natal	REGION: ALL
12.6	NEWCASTLE TO NORMANDIEN.	
	FROM NEWCASTLE TAXI RANK EXIT WITH TERMINUS STREET TUP TURN RIGHT WITH SCOTT STREET TO LENNOXTON WITH ROAD P3 RETURNING USING SAME ROUTE.	
12.7	NEWCASTLE TO ESTCOURT. FROM NEWCASTLE APPROVED TAXI RANK, TURN RIGHT AT VOOF STREET, TURN RIGHT ENTER ALLEN STREET, TURN RIGHT TO N11 TURN TO PETERS ROAD, TURN RIGHT TO COLENSE ROAD, TURN I ROAD, TURN RIGHT TO HARDING STREET ENTER APPROVED EST THE SAME ROUTE TO NEWCASTLE.	I, TURN LEFT TO HELPMEKKAR, LEFT TO R103, ENTER ALEXANDRA
12.8	NEWCASTLE TO PITERMARITZBURG. FROM NEWCASTLE APPROVED TAXI RANK PROCEED ACROSS TEI VOORTREKKER STREET, TURN LEFT TO KIRKLAND STREET, TURN TURN LEFT TO N11, TURN LEFT TO HELPMEKKAR ROAD, TURN RIG INDUSTRIAL, TURN RIGHT TO COLENSO ROAD, TURN RIGHT TON3 TURN LEFT TO EAST STREET ENTER PIETERMARITZBURG APPRO SAME ROUTE TO NEWCASTLE.	I RIGHT ENTER ALLEN STREET, GHT TO PETERS ROAD THROUGH G, TURN LEFT TO CHURCH STREET,
12.9	NEWCASTLE TO DURBAN. FROM NEWCASTLE APPROVED TAXI RANK, PROCEED ACROSS TE VOORTREKKER STREET, TURN LEFT INTO KIRKLAND STREET, TUF PROCEED STRAIGHT, TURN RIGHT TO N11, TURN LEFT TO HELPM ROAD, TURN RIGHT TO COLENSO ROAD, TURN LEFT TO R103, TUF STREET, TURN LEFT TO ALBERT ROAD, TURN RIGHT TO MNGENI F TAXI RANK CORNER OF UMNGENI ROAD AND OSBORN ROAD. RET NEWCASTLE.	RN RIGHT ENTER ALLEN STREET EKKAR, TURN RIGHT TO PETERS RN LEFT TO N3, TURN LEFT TO ALICE ROAD ENTER APPROVED DURBAN
12.10	MADADENI TO SECTION 6 IN NEWCASTLE TO NONGOMA. FROM MADADENI SECTION 6 PROCEED STRAIGHT TO CAVAN FAR INTERSECTION ENTER P483 ROAD, VIA OSIZWENI TO UTRECHT, TU INTERSECTION ENTER R34 ROAD PROCEED STRAIGHT VIA NHLAZ BLOOD RIVER ENTER R33 AND R34 TO VRYHEID PROCEED STRAIG REACHING VRYHEID ON REACHING R34 ROAD PROCEED STRAIGH ENTER R69 ROAD LOUWSBURG, PROCEED STRAIGHT VIA DRIEFO RIGHT ENTER R618 ROAD VIA NGOME FOREST, VIA BENEDICT HO PROCEED STRAIGHT ENTER NONGOMA TAXI RANK, RETURN SAW AND NEWCASTLE.	URN RIGHT AT UTRECHT ROAD ADELO SCHOOL, TURN LEFT AT GHT AT CROSS ROADS BEFORE IT VIA BHEKUZULU TOWNSHIP NTEIN, VIA CORONATION, TURN DSPITAL TO NONGOMA TOWN
12.11	FROM APPROVES TAXI RANK IN NEWCASTLE PROCEED STRAIGHT VOORTREKKER STREET, TURN LEFT AT KIRKLAND STREET, TURN STRAIGHT, VIA ARBOR PARK SUBURB, TURN LEFT ENTER N11 RO/ ROAD VIA OSIZWENI ROAD TO UTRECHT, TURN RIGHT AT UTRECH ROAD. PROCEED STRAIGHT AT BLOOD RIVER CROSSROAD PROC ROAD TO NQUTHU APPROVED TAXI RANK DESTINATION, RETURN	RIGHT AT ALLEN STREET PROCEED AD THEN TURN RIGHT INTO P483 IT ROAD INTERSECTION ENTER R34 EED ACROSS R33 ROAD ENTER P54
12.12	FROM APPROVED TAXI RANK IN NEWCASTLE PROCEED STRAIGH VOORTREKKER STREET, TURN LEFT AT KIRKLAND STREET, TURN STRAIGHT, VIA ARBOR PARK SUBURB. TURN LEFT ENTER N11 RO/ VIA OSIZWENI TO UTRECHT, TURN RIGHT AT UTRECHT ROAD INTE PROCEED STRAIGHT AT BLOOD RIVER PROCEED STRAIGHT ACRO NQUTHU, TURN LEFT AT KWAGRACE SHOPPING CENTRE PROCEED MONDLO. TURN LEFT TO MONDLO TAXI RANK. RETURN SAME ROU	I RIGHT AT ALLEN STREET PROCEED AD, TURN RIGHT INTO P483 ROAD ERSECTION ENTER ROAD R34 ROAD. DSS R33 ROAD ENTER P54 ROAD TO ED STRAIGHT ON THAT ROAD ENTER
12.13	FROM NEWCASTLE TAXI RANK AND FROM MADADENI SECTION 6 T RANK IN NEWCASTLE PROCEED STRAIGHT ACROSS TERMINUS S STREET, TURN LEFT AT KIRKLAND STREET, TURN RIGHT AT ALLAN STRAIGHT VIA ARBOR PARK SUBURBS, TURN LEFT ENTER N11 RC RIGHT INTO P483 PROCEED STRAIGHT TURN LEFT AT CAVERN RC RETURN THE SAME ROAD TO CAVERN ROBOT, TURN LEFT AT ROB OSIZWENI TO UTRECHT, TURN RIGHT AT UTRECHT ROAD INTERSI	TREET, INTO VOORTREKKER N STREET (MAIN STREET) PROCEED DAD PROCEED STRAIGHT, TURN DBOT TO (PICK UP POINT) SECTION 6 BOT, ENTER P483 ROAD, VIA

	transport Department: Transport Province of KwaZulu-Natal	GAZETTE LGKZNG19-2018- AUG
12.14	NEWCASTLE TO FRANKFORT	REGION: ALL
	FROM NEWCASTLE TAXI RANK EXIT WITH VOORTREKK STREET AND TURN LEFT TO 31 ALLEN STREET AND TUR AND TURN LEFT TO R34 ENTER WITH BACK STREET FR NAMAHADI STREET ENTER INTO APPROVED TAXI RANK SAME ROUTE.	RN LEFT TO ROAD R34 TURN RIGHT TO R103 ANKFORT WITH RIGHT AND TURN RIGHT
12.15	NEWCASTLE TO VREDEFROM. NEWCASTLE TAXI RANK EXIT WITH VOLKTREKKER STR LEFT TO 31 ALLEN STREET AND TURN LEFT TO VREDE KERK STREET AND TURN RIGHT WITH CILLERS STREET RETURN USING THE SAME ROUTE.	AND TURN RIGHT TO R543 TURN LEFT WITH
12.16	FROM NEWCASTLE TAXI RANK EXIT VOLTREKKER STRI TO31 ALLEN STREET AND TURN LEFT TO ROAD R34 TO TO APPROVED MEMELSDORP TAXI RANK AND RETURN	MEMEL TURN RIGHT WITH EELIFEES STREET
12.17	FROM NEWCASTLE TO WITBANK	
	FROM NEWCASTLE TAXI RANK EXIT WITH VOLTREKKEF STREET AND TURN LEFT INTO 31 ALLEN STREET ENTER AMESFOORT N11 ENTER WITH SCHEOING STREET TUR R39 TO MARGEZON ENTER WITH R39 TURN RIGHT TO F R545 CHURCH STREET TURN RIGHT WITH CLER STREE PROVINCIAL ROAD TO WITBANK ENTER WITH PROVINC STREET TURN LEFT TO EADIE STREET IN WITBANK TO	R VOLKRUST WITH LAINGSNEK STREET TO N LEFT TO SYBRAND VAN NIE KERK STREET AT TURN LEFT TO R39 TO BETHAL ENTER WITH T TURN LEFT WITH R545 TURN LEFT TO IAL STREET TURN RIGHT TO VOLKTREKER APPROVED WITBANK TAXI RANK AND RETURN.
12.18	FROM NEWCASTLE TAXI RANK ENTER TERMINUS STRE TURN LEFT INTO ALLEN STREET PROCEED STRAIGHT. INTO ALLEN STREET PROCEED STRAIGHT, TURN LEFT TO CHARLESTOWN ENTER LANGS NEL STREET AT VOL DE KOCK STREET INTO R543, PROCEED STRAIGHT TO R543 ENTER VAN REBECK STREET AT WAKKERSTROOM STRAIGHT THROUGH WAKKERSTROOM ENTER R54 PRO (MABLOLA)	TURN LEFT AT KIRKLAND STREET, TURN LEFT NEAR RTI OFFICE ROAD PROCEED STRAIGHT KRUST PROCEED STRAIGHT, TURN RIGHT AT VUKUZAKHE TOWN SHIP PROCEED ALONG M, TURN LEFT AT KRUGER STREET PROCEED
12.19	NEWCASTLE TO PIET RETIET.	
	FROM NEWCASTLE TAXI RANK EXIT WITH VOLKTREKKE STREET AND TURN LEFT TO 31 ALLEN STREET AND TUR VOLKRUST WITH LAINGSNEK STREET AND TURN RIGHT AMABOLA ENTER WITH R543 TO PIET RETIEF ENTER W END STREET AND TURN LEFT WITH BRAND STREET AN APPROVED TAXI RANK IN PIET RETIEF AND RETURN US	RN LEFT VOLKRUST ROAD N11 ROAD TO TO ROAD R543 TO WAKKERSTROOM TO ITH KRUGER STREET AND TURN WITH WEST D TURN LEFT WITH MARK STREET ENTER INTO
12.20	FROM NEWCASTLE TAXI RANK EXIT WITH VOLTREKKEF STREET AND TURN LEFT TO 31 ALLEN STREET ENTER AMEEFOORT N11 ENTER WITH SCHEPING STREET, TUF R39 TO MARGEZON ENTER WITH R39 TURN RIGHT TO F LEFT N17 ERMELO ROAD ENTER TO BETHAL SCHWEPIN TURN LEFT AND TURN RIGHT TO CLER STREET TO APP USING THE SAME ROUTE.	TO VOLKRUST WITH LAINGSNEK TO RN LEFT TO SYBRANDS VAN NIE KERK STREET R17, TURN RIGHT TO R39 TO BETHAL TURN NG STREET, TURN LEFT TO CHURCH STREET
12.21	FROM NEWCASTLE TO ERMELO.	
	FROM NEWCASTLE TAXI RANK EXIT WITH VOLKTREKKE STREET AND TURN LEFT TO 31 ALLEN STREET AND TU ENTER TO VOLKRUST WITH LAINGSNEK STREET AREM WITH KIRK STREET AND TURN RIGHT TO JOUBERT STR TURN RIGHT TO NAUDE STREET TO APPROVED ERMEL ROUTE.	RN LEFT TO JOIN N11 ROAD TO VOLKRUST ESFORT ENTER WITH N11 ROAD TO ERMELO EET AND TURN LEFT TO ENNIS STREET AND
12.22	FROM NEWCASTLE TAXI RANK EXIT WITH VOLTREKER AND TURN LEFT TO 31 ALLEN STREET, TURN LEFT TO N WITH LAINGNEK STREET, TURN LEFT TO SAREL CILLIEF VOLKRUST TAXI RANK AND RETURN RIGHT WITH LOUW STREET RETURNING USING THE SAME ROUTE.	I11 ROAD VOLKRUST ENTER TO VOLKRUST

1	<u></u>	4		<u> </u>
J.		transport		GAZETTE
A		Department: Transport		LGKZNG19-2018- AUG
- Lingan	ALLE SALVE	Province of KwaZulu-Nata	I	REGION: ALL
12.23	FROM NE	WCASTLE TO SECUNDA		
	STREET A ENTER TO RIGHT TO RIGHT TO R546 AND APPROVE	AND TURN LEFT TO 31 ALLE O VOLKRUST WITH LAINGS O DANPIENAAR STREET RO O LOMBATH STREET AND T O TURN RIGHT TO A LUTHU	WITH VOLTREK STREET AND TURN LEF EN STREET AND TURN LEFT TO JOIN N11 NEK STREET AND TURN LEFT TO JOUBE AD R23 ENTER TO STANDERTON WITH B URN LEFT TO BOUMANN STREET R50 AN LI STREET AND TURN LEFT TO SEOKODI ITH PAUL KRUGER STREET EXIT WITH E	ROAD TO VOLKRUST RT STREET AND TURN OTHA STREET AND TURN D TURN RIGHT TO ROAD BENG ENTER TO
12.24	NEWCAS	TLE TO AMERSFOORT.		
	AND TUR	N LEFT TO 31 ALLEN STRE EK STREET N11 AMERSFO	WITH TERMINUS STREET TURN LEFT WI ET AND JOIN N11 ROAD TO VOLKRUST EI ORT ENTER WITH SCHEDING STREET INT	NTER VOLKRUST WITH
12.25	FROM TA KIRKLANI DRAKENS TURN RIC TURN LEI CENTRE,	D STREET, TURN LEFT INTO BBURG DRIVE PROCEED S BHT INTO AMETHYST ROAD FT INTO VICTORIA ROAD PI	STREET TURN LEFT AT VOORTREKKER S D ALLEN STREET, PROCEED STRAIGHT T IRAIGHT, VIA MONTE VISTA, TURN LEFT D PROCEED STRAIGHT TURN RIGHT AT D ROCEED STRAIGHT VIA AMAJUBA LODGE TO ALLEN STREET PICK AND DROP TO A	URN RIGHT AT INTO AQUAMARINE DRIVE, RAKENSBURG DRIVE, E, CHECKERS SHOPPING
12.26	KIRKLANI PARK SU OSIZWEN STRAIGH STRAIGH PROCEEI INTERSE	D STREET TURN RIGHT AT BURB TURN LEFT ENTER N II, UTRECHT TURN RIGHT A T TURN LEFT AT BLOODRIN T TO STILWATER BP GARA D ON R34 TO BHEKZULU TO CTION ENTER R66 ROAD TO	CEED STRAIGHT ACROSS TERMINUS STI ALLEN STREET (MAIN STREET) PROCEEI I11 ROAD, PROCEED STRAIGHT TURN RIG IT UTRECHT ROAD INTERSECTION ENTE /ER ROAD INTERSECTION ENTER R33 AN GE TURN RIGHT AT CROSS ROAD BEFOF DWNSHIP ENTER R69 ROAD TO LOUWSB D MAGUDU, TURN LEFT ENTER N2 ROAD RN SAME ROUTE TO NEWCASTLE.	D STRAIGHT TO ARBOR GHT INTO R483 TO R R34 ROAD PROCEED ID R34 PROCEED RE REACHING VRYHEID URG TURN LEFT AT ROAD
12.27	TURN LEI PARK SU R621 ROA	FT KIRKLAND STREET, TUR BURB, TURN RIGHT INTO N AD TO SKOBARIN SETTLEM IRN LEFT TO DANNHAUSEF	ER TERMINUS STREET, TURN LEFT AT VO IN RIGHT INTO ALLEN STREET PROCEED 111 ROAD PROCEED STRAIGHT TO BALLE IENT PROCEED STRAIGHT TURN RIGHT E RAPPROVED TAXI RANK, RETURN WITH S	STRAIGHT TO ARBOR NGICH TURN LEFT INTO NTER DANNHAUSER
12.28	NEWCAS	TLE TO UTRECHT.		
	AND TUR	N LEFT TO 31 ALLEN STRE D TURN LEFT TO UTRECH	HVOORTREKKER STREET TURN LEFT TO ET AND TURN LEFT TO JOIN N11 ROAD T I INTO APPROVED TAXI RANK AND RETU	URN RIGHT TO UTRECHT
12.29	VOORTRI ALLEN ST PROCEEL ROAD INT R33 ROAI PROCEEL	EKKER STREET PROCÉED REET PROCEED STRAIGH D STRAIGHT, TURN RIGHT I RERSECTION ENTER R34 R D AND R34 PROCEED STRA D STRAIGHT ENTER R33 R0	OCEED STRAIGHT ACROSS TERMINUS ST STRAIGHT, TURN LEFT AT KIRKLAND STF T VIA ARBOR PARK SUBURB, TURN LEFT INTO P483 VIA OSIZWENI TO UTRECHT, T OAD PROCEED STRAIGHT, TURN LEFT A NGHT TO VRYHEID, TURN LEFT AT STILW DAD TO PAULPIETERSBURG TURN RIGHT IETERSBURG TAXI RANK. RETURN SAME	REET, TURN RIGHT AT ENTER N11 ROAD URN RIGHT AT UTRECHT T BLOOD RIVER ENTER ATER BP GARAGE T AT KRUGER STREET
12.30	VOORTRI ALLEN ST PROCEEL ROAD INT R33 ROAI PROCEEL	EKKER STREET PROCEED REET PROCEED STRAIGH STRAIGHT, TURN RIGHT I RERSECTION ENTER R34 R O AND R34 PROCEED STRA STRAIGHT ENTER R33 R0	DEED STRAIGHT ACROSS TERMINUS ST STRAIGHT, TURN LEFT AT KIRKLAND STF T VIA ARBOR PARK SUBURB, TURN LEFT INTO P483 VIA OSIZWENI TO UTRECHT, T OAD PROCEED STRAIGHT, TURN LEFT AT NGHT TO VRYHEID, TURN LEFT AT STILW DAD TO PAULPIETERSBURG TURN RIGHT IETERSBURG TAXI RANK. RETURN SAME	REET, TURN RIGHT AT ENTER N11 ROAD URN RIGHT AT UTRECHT T BLOOD RIVER ENTER ATER BP GARAGE T AT KRUGER STREET

	transport Department: Transport Province of KwaZulu-Natal	GAZETTE LGKZNG19-2018- AUG REGION: ALL
12.31	FROM NEWCASTLE TAXI RANK EXIT WITH VOLKTREKER STREET TUR STREET AND TURN LEFT 31 ALLEN STREET AND TURN TO JOIN ROAD VOLKRUST WITH LAINGSNEK STREET AND TURN LEFT TO JOUBERT A DANPIENAAR STREET ROAD R23ENTER STANDERTON WITH BOTHA S STREET ENTER TO APPROVED STRANDERTON TAXI RANK EXIT WITH AND RETURN USING THE SAME ROUTE.) N11 TO VOLKRUST TO ENTER AND TURN RIGHT TO STREET TURN RIGHT TO VRY
12.32	NEWCASTLE TO WITBANK.	
	FROM NEWCASTLE TAXI RANK EXIT WITH VOLTREKKER STREET AND STREET AND TURN LEFT INTO 31 ALLENSTREET ENTER VOLKRUST W AMESFOORT N11 ENTER WITH SCHEOING STREET TURN LEFT TO SY R39 TO MARGEZON ENTER WITH R39 TURN RIGHT TO R17 TURN LEFT R545.	VITH LAINGSNEK STREET TO BRAND VAN NIE KERK STREET
12.33	FROM MADADENI CHECKERS LEFT TO BEER WHOLESALE, TURN RIGH SECTION 2 TURN RIGHT TO MAJUBA COLLEGE PASS MAGISTRATE OF AT INGAGANE RIVER PROCEED TO MATUKUZA ROBOT PROCEED STF KARBOCHEM, TURN LEFT ENTER ROAD N11 AND TURN RIGHT INTO A LEFT R34 RIGHT R103 RIGHT N3 RIGHT M2 NORTH LEFT TO RAILWAY AND RETURN.	FICE PROCEED TO TURN RIGHT RAIGHT TO RAILWAY STATION ILLEN STREET TO NEWCASTLE
12.34	MADADENI TO NEWCASTLE.	
	FROM KWAHOFINA ECANAN SECTION NEW SETTLEMENT HOUSING A STRAIGHT ON ROAD BETWEEN SECTION 3 AND RIVERSIDE HOUSING STRAIGHT VIA METHODIST CHURCH VIA SECTION 1 CLINIC AND TAXI RANK PROCEED STRAIGHT, TURN LEFT AT KWAMAVUSO CORNER HO LEFT AT LUTHERAN CHURCH PROCEED STRAIGHT, TURN RIGHT EMB GARAGE, VIA AMAJUBA DISTRICT OFFICE IKHWEZI SECTION AND VIA ROBOT, TURN RIGHT TO INGAGANE INTERSECTION, TURN RIGHT AT INGAGANE RIVER VIA RAILWAY STATION MATUKUSA NEW TOWNSHIP (MATUKUSA) ROBOT PROCEED STRAIGHT VIA RAILWAY STATION KAF ROAD N11 AND TURN RIGHT INTO ALLEN STREET TO NEWCASTLE, VI. PROCEED ON ALLEN STREET ENTER NEWCASTLE, TURN LEFT AT KIF VOORTREKKER STREET PROCEED STRAIGHT ACROSS TERMINUS ST THE SAME ROUTE TO MADADENI TOWNSHIP.	AT FOUR WAY STOP PROCEED RANK, TURN RIGHT AT SECTION 1 OUSE PROCEED STRAIGHT, TURN SONGOLWENI CHURCH, VIA BP SAPS STATION MADADENI AT THE ROBOT CROSSING AT KEYWAY MOTORS RBOCHEM, TURN LEFT ENTER A ARBOR PARK TOWN HOUSES, RKLAND STREET, TURN RIGHT AT
	OR TURN RIGHT AT KEYWAY MOTORS ROBOT INTO ALBERT WESSELS RE NEWCASTLE TEXTILE INDUSTRIES AND HEAVY ENGINEERING INDUST ENGINE GARAGE. VIA FOUR WAY STOP PROCEED STRAIGHT, TURN F TESTING STATION, TURN RIGHT ENTER HARDWICK STREET, TURN LE HARDING STREET PROCEED STRAIGHT, TURN RIGHT AT BP GARAGE INTO ALLEN STREET PROCEED STRAIGHT, TURN LEFT AT KIRKLAND VOORTREKKER STREET PROCEED STRAIGHT ACROSS TERMINUS ST APPROVED TAXI RANK. RETURN WITH SAME ROUTE TO MADADENI TO	TRY. PROCEED STRAIGHT VIA RIGHT AT ROBOT VIA KARDBRO EFT AT KINGS HOTEL INTO AND BRAD LOWS FURNISHERS, STREET, TURN RIGHT INTO REET ENTER NEWCASTLE
12.35	FROM MADADENI LIBRARY AND COMMUNITY HALL, TURN LEFT INTO E AT ROBOT, AND PROCEED TO AMAJUBA COLLEGE, MAGISTRATE OFF LIBRARY, TURN RIGHT TO ROAD INTERSECTION BETWEEN SECTION 2 KWASBALI TAVERN (BETWEEN 2 AND 3), TURN LEFT METHODIST CHU CLINIC, KHUZANI SHOPPING CENTRE, PROCEED STRAIGHT TO BP GA MUNICIPALITY OFFICE, IKHWEZI SECTION/POLICE STATION, TURN RIG INGAGANE ROAD INTERSECTION. TURN RIGHT AT THE ROBOT CROSS MATUKUSA NEW TOWNSHIP AT KEYWAY MOTORS (MATUKUSA) ROBO RAILWAY STATION KARBOCHEM. TURN LEFT ENTER ROAD N11 AND F NEWCASTLE INTO ARBOR PARK TOWN HOUSES, PROCEED ON ALLEN TURN LEFT AT KIRKLAND STREET, TURN RIGHT AT VOORTREKKER S' TERMINUS STREET ENTER APPROVED NEWCASTLE TAXI RANK. RETU MADADENI TOWNSHIP	FICE. OR FROM MADADENI 2 AND 3, TURN LEFT TO JRCH, PROCEED TO SECTION 1 ARAGE, AMAJUBA DISTRICT GHT AT ROBOT, TURN RIGHT TO SING INGAGANE RIVER TO OT PROCEED STRAIGHT TO RIGHT INTO ALLEN STREET TO N STREET ENTER NEWCASTLE. TREET PROCEED ACROSS



transportDepartment:

Transport Province of KwaZulu-Natal



REGION: ALL

12.36 FROM MADADENI HIGH SCHOOL, TURN RIGHT AT EMATSHENI AMHLOPHE TO ENYOKENI SECTION 3, TURN LEFT VODACOM CONTAINERS TO BHEKUKUPHIWA RESTAURANT, LEFT AT EHASHINI STOP TO ST JOHN CHURCH, TURN RIGHT TOWARDS SHOPRITE CENTRE, RIGHT AT CLINIC NO.7, TO KWASBALI TAVERN, TURN LEFT AT METHODIST CHURCH, TO CLINIC NO.1 AT SECTION 1 TO SECTION1, TURN LEFT AT BP GARAGE, TO AMAJUBA MUNICIPALITY OFFICE, INTO IKHWEZI SECTION, TO MADADENI POLICE STATION, TURN RIGHT AT ROBOT, RIGHT AT INGAGANE INTERSECTION ROBOT, ENTER ROAD 0483 FROM UTRECHT, OSIZWENI TO NEWCASTLE, TURN RIGHT AT KEYWAY MOTORS TO EMABHODI, PROTECTION SERVICE TURN ENTER RIGHT ALLEN STREET AT KEYWAY MOTORS PROCEED STRAIGHT, INTO RAILWAY STATION, KARBOCHEM OFF-RAMP TURN LEFT ENTER N11, TURN RIGHT AT ALLEN STREET TO NEWCASTLE, PROCEED ON ALLEN STREET, TURN LEFT AT KIRKLAND STREET, TURN RIGHT AT VOORTREKKER STREET, PROCEED ACROSS TERMINUS STREET ENTER APPROVED NEWCASTLE TAXI RANK. RETURN WITH SAME ROUTE TO MADADENI TOWNSHIP ALTERNATE: ROUTE STARTING POINT SAME AS ABOVE BUT AT KEYWAY MOTORS PROCEED STRAIGHT, TO RAILWAY STATION, TO KARBOCHEM OFF-RAMP, TURN LEFT ENTER N11, TURN RIGHT AT ALLEN STREET TO NEWCASTLE, PROCEED STRAIGHT INTO ARBOR PARK SUBURBS PROCEED ALONG TERMINUS STREET ENTER NEWCASTLE APPROVED TAXI RANK. RETURN SAME ROUTE TO MADADENI TOWNSHIP FROM ZENZELE SHOPPING CENTRE, TURN RIGHT AT MADADENI HOSPITAL, TURN LEFT AT THOKOZA SHOPPING CENTRE, TURN RIGHT AT SCHOOL FOR DEAF, TURN LEFT CLINIC NO.5, SECTION5, VIA 12.37 NTOBEKO L. P. SCHOOL, TURN LEFT OR RIGHT AMAJUBA COLLEGE, VIA MAGISTRATE OFFICE, VIA POLICE STATION, TURN RIGHT TO INGAGANE INTERSECTION, TURN RIGHT AT THE ROBOT CROSSING INGAGANE RIVER, VIA MATUKUSA NEW TOWNSHIP. AT KEWAY MOTORS (MATUKUSA) ROBOT TURN RIGHT AT INTERSECTION BETWEEN 5 AND 2 TOWARDS BEER WHOLESALE. TURN LEFT AT ROBOT. PROCEED. TURN LEFT AT CLINIC 3 SECTION 3 VIA KWASIBALI TAVERN, TURN LEFT AT METHODIST, VIA SECTION I, VIA AMAJUBA DISTRICT OFFICE, VIA KHUZANI SHOPPING CENTER, LEFT AT BP GARAGE, VIA MAGISTRATE VIA AMAJUBA DISTRICT, VIA IKHWEZI SECTION, TURN RIGHT AT MADADENI POLICE STATION ROBOT, PROCEED STRAIGHT TURN RIGHT INTO P483 ROAD TO MATUKUSA NEW SETTLEMENT (PICK AND DROP) PROCEED STRAIGHT, TURN AT KEWAY MOTORS INTO ASIPHEPHE ROAD PROCEED STRAIGHT ENTER ALBERT WESSELS DRIVE TO NEWCASTLE TEXTILE INDUSTRIES OFFLOAD AND LOAD ALL AROUND TEXTILE INDUSTRIES OR RETURN WITH SAME ROUTE TO MADADENI APPROVED TAXI RANK. PROCEED TURN LEFT AT CLINIC 3 SECTION 3 VIA KWASBALI TAVERN, LEFT AT METHODIST, VIA SECTION 1, VIA AMAJUBA DISTRICT OFFICE, VIA KHUZANI SHOPPING CENTER, LEFT AT BP GARAGE VIA MAGISTRATES OFFICE VIA AMAJUBA DISTRICT VIA IKHWEZI SECTION, RIGHT AT MADADENI POLICE STATION ROBOT, PROCEED TO NEWCASTLE OR RETURN WITH SAME ROUTE TO APPROVED CHECKERS TAXI RANK. FROM BREWERY (SORGHUM BEER) TOWN MILES TAVERN (KWAMSIMANGO), TURN LEFT AT BREWERY, 12.38 VIA ITHALA INDUSTRIAL SITE AT SECTION 6, TURN RIGHT ACROSS ROAD MOYOMUHLE TAXI RANK, TURN RIGHT AT KWADLAMINI CORNER HOUSE BETWEEN HOSPITAL AND SECTION 6, PROCEED STRAIGHT, TURN LEFT ZENZELE SHOPPING CENTER AT SECTION 5, PROCEED BETWEEN SECTION5 AND MADADENI HOSPITAL. TURN RIGHT AT ROAD INTERSECTION SHORT HOMES. VIA CRIPPLE CENTRE VIA EDUCATION (OFFICE CIRCUIT OFFICE) ROAD BETWEEN SECTION 5 OPENING VELD, VIA AMAJUBA TECHNOLOGY CENTRE, LEFT ENTER ROAD FROM OLD KZT DEPOT, BEER WHOLESALER, VIA AMAJUBA COLLEGE, VIA MAGISTRATE OFFICE PROCEED STRAIGHT TO INGAGANE RIVER, VIA MATUKUSA NEW TOWNSHIP. AT KEWAY MOTORS (MATUKUSA) ROBOT PROCEED STRAIGHT VIA RAILWAY STATION, KARBOCHEM, TURN LEFT ENTER ROAD N11 AND RETURN RIGHT INTO ALLEN STREET TO NEWCASTLE, VIA ARBOR PARK TOWN HOUSES, PROCEED ON ALLEN STREET ENTER NEWCASTLE, TURN LEFT AT KIRKLAND STREET, TURN RIGHT AT VOORTREKKER STREET, PROCEED ACROSS TERMINUS ENTER APPROVED NEWCASTLE TAXI RANK. RETURN WITH SAME ROUTE TO MADADENI TOWNSHIP. 12.39 FROM N SECTION TAXI RANK KWANYEMBE, TURN RIGHT ENTER P SECTION ENTER ROAD FROM P1 STOP, VIA POST BOX, TURN LEFT AT STAFFORD CLINIC OR RIGHT. TURN RIGHT ENTER M SECTION. TURN RIGHT AT ROAD INTERSECTION VIA DEDANGIFUNDE HIGH SCHOOL, TURN LEFT MUZIKAYISE JUNIOR PRIMARY, TURN RIGHT ENTER L SECTION STRAIGHT TURN LEFT ON ROAD BETWEEN SECTION 7 AND SECTION 6 TO MADADENI BREWERY VIA VIRGINIA SUPERMARKET, VIA MADADENI LIGHT INDUSTRIES, VIA BINDA HARDWARE MOYOMUHLE TAXI RANK AND COMMUNITY CENTRE. AT ROBOT TURN RIGHT ENTER MAIN ROAD P483 FROM NEWCASTLE TO OSIZWENI, BUFFALO FLATS AND UTRECHT TO NEWCASTLE AT INGAGANE ROBOT CROSS-OVER INGAGANE RIVER TURN LEFT AT KEYWAY MOTORS ROBOT INTO ASIPHEPHE ROAD ENTER ALBERT WESSELS ROAD. VIA LIGHT AND TEXTILE INDUSTRIES EMABHODINI TO NEWCASTLE VIA PROTECTION SERVICE TURN RIGHT ALLEN STREET PROCEED TURN LEFT AT KIRKLAND STREET, TURN RIGHT AT VOORTREKKER STREET PROCEED ACROSS TERMINUS STREET, ENTER APPROVED NEWCASTLE TAXI RANK. RETURN WITH

SAME ROUTE TO MADADAENI TOWNSHIP.

		transport		0 A 7FTTF
		transport Department: Transport		GAZETTE LGKZNG19-2018-
	ALLANE SALITE	Province of KwaZulu-Nata	I	AUG REGION: ALL
12.40	TURN LE HOSPITA AMAJUB/ MAGISTF ROBOT F ASIPHEP AND LIGH ALTERNA	FT RASTA PAZZA SHOP, ST L, TURN RIGHT AT INTERSI A TECHNOLOGY CENTRE, T RATES OFFICES AND MADA ROAD 483, VIA MATUKUSA N HE ROAD, PROCEED STRA HT INDUSTRIES. ATIVE ROUTE	HOUSE RIGHT, ENTER ROAD BETWE RAIGHT, VIA ZENZELE SHOPPING C ECTION, VIA CRIPPLE CENTRE AND ' URN LEFT ENTER SECTION 2, VIA A DENI POLICE SERVICE, TURN LEFT IEW SETTLEMENT, AT AMATUKUSA IGHT ENTER ALBERT WESSELS ROA	OMPLEX, VIA MADADENI VIA CIRCUIT OFFICE, VIA MAJUBA COLLEGE, VIA AT INGAGANE INTERSECTION ROBOT, TURN RIGHT INTO AD, VIA EMABHODINI TEXTILE
	TURN RIG AT HOUS MADADE CIRCUIT COLLEGE STATION PROCEE STRAIGH ACROSS ROUTE T	GHT AT MCEBOWOLWAZI P SE L597, TURN RIGHT AT MA NI HOSPITAL, TURN RIGHT OFFICE, VIA AMAJUBA TEC E, VIA MAGISTRATES OFFIC I, TURN RIGHT AT ASIPHEP D STRAIGHT, VIA PROTECT IT, TURN LEFT AT KIRKLAN TERMINAL STREET, ENTEF TO MADADENI SECTION.	ULAKAHLE CRÈCHE, VIA MCEBOWO RIMARY SCHOOL, TURN LEFT AT L F ZULU HIGH SCHOOL, TURN LEFT AT AT ROAD INTERSECTION, VIA CRIPF HNOLOGY, TURN LEFT, ENTER SEC E AND SAPS STATION, PROCEED S HE ROAD, ENTER ALBERT WESSELS ION SERVICES, TURN RIGHT, ENTER O STREET, TURN RIGHT AT VOORTR NEWCASTLE APPROVED TAXI RAN	POST OFFICE BOX, TURN LEFT T ZENZELE SUPERMARKET, VIA PLE CENTRE, VIA EDUCATION TION 2 ROAD, VIA AMAJUBA TRAIGHT, VIA IKHWEZI & ROAD, VIA AMABHODINI R ALLEN STREET, PROCEED REKKER STREET, PROCEED IK AND RETURN WITH SAME
12.41	STORE, 1 REST ON MKHULU GO STRA AT EKHA RIGHT A INDUSTR COMMUN UTRECH RETURN RAMP, TI ARBOR F	FURN RIGHT STRAIGHT, AC I THE RIGHT, ENTER P 1 SE KHULU STORE, TURN RIGH NGHT VIA EKUPHAKAMENI MDUZE LIQUOR STORE L S T MADADENI BREWERY VIA RIES, VIA BINDA BUILDING M NITY CENTRE. AT ROBOT TO T- STRAIGHT ACROSS INGA RIGHT TO ALBERT WESSE JRN LEFT ENTER N11 ABOU PARK STRAIGHT INTO TOWN	RAVEL ROAD, VIA SIZAMOKUHLE PR ROSS THE THEKU RIVER/BUTHELEZ CTION (MTN ARIAL) BUHLEBOMSHA T AT KUSAKUSA/SOMETHING XM SE STORE, TURN LEFT AT LOKOTHWAY ECTION, VIA MADODA BUTCHERY A VIRGINIA SUPPLY STORE, STRAIGH JATERIAL SUPPLY STORE, STRAIGH ISR RIGHT ENTER MAIN ROAD FROI GANE RIVER ROBOT TO THE NEXT LS DRIVE OR STRAIGHT, VIA RAILWA JT 1 KILOMETER DRIVE TURN RIGHT N (ALLEN STREET) TURN LEFT AT KI R APPROVED NEWCASTLE TAXI RAN	ZI SHOP 1087, VIA HLONIPHANI DO SHOP, TURN LEFT AT ECTION, VIA EYAKHO COMPLEX 'O BRICK BLOCKS, TURN RIGHT ND CAFÉ ENTERPRISE, TURN ADENI LIGHT TEXTILE T MOYOMUHLE TAXI RANK VIA M NEWCASTLE TO OSIZWENI ROBOT VIA KEYWAY MOTORS, AY STATION KARBOCHEM OFF- I INTO ALLEN STREET, VIA RKLAND STREET, TURN RIGHT
12.42	FROM P1 THE COF VIA EYAH LOKOTHY PROCEE SECTION MOTORS TURN LE PROCEE VIA CIRC AMAJUB/ ACROSS TURN RIG WESSEL ACROSS ENTER H HARDWIG PROCEE STREET,	RNER PROCEED STRAIGHT, KHO SHOPPING COMPLEX F WAYO BRICK & TILE SUPPL D, STRAIGHT TURN RIGHT, I 6, TURN LEFT PROCEED S SPARES. PROCEED STRAI FT AT ZENZELE SHOPPING D STRAIGHT TURN RIGHT E UIT OFFICE, VIA AMAJUBA A COLLEGE, VIA AMAJUBA A COLLEGE, VIA MAGISTRA ROBOT, TURN RIGHT ON F GHT KEYWAY ROBOT ENTE S DRIVE, VIA EMABHODINI 4 WAY STOP TURN RIGHT IARDWICK STREET, TURN (CK STREET PROCEED STRA D STRAIGHT, TURN LEFT. A TURN RIGHT AT VOORTRE	TRAIGHT TO KWAMAKHULUKHULU S TURN RIGHT ENGULUBENI OR KUS, PROCEED STRAIGHT VIA EKHAMDUZ Y, TURN RIGHT AT EKHAMDUZELIQU AT INTERSECTION, ENTER ROAD BE TRAIGHT, VIA AMAZULU HIGH SCHC GHT ON ROAD BETWEEN MADADEN CENTRE ENTER ROAD BETWEEN S ENTER ROAD SECTION 5 AND OPEN TECHNOLOGY CENTRE PROCEED S TES OFFICE, VIA MADADENI POLICE 483 ROAD, TO NEWCASTLE, VIA MA R ASIPHEPHE ROAD PROCEED STR PROCEED STRAIGHT VIA ENGINE GA AT ROBOT INTO FARADAY STREET, DR PROCEED STRAIGHT, VIA VLAM C AIGHT, TURN LEFT KINGS HOTEL EN LLEN STREET PROCEED STRAIGHT KKER STREET PROCEED STRAIGHT AME ROUTE TO P1 SECTION7.	AKUSA ENTER M-SECTION 7, ZE STORE, TURN LEFT AT JOR STORE ENTER L SECTION ETWEEN SECTION 7 (L0 AND DOL, TURN LEFT AT EYETHU II HOSPITAL AND SECTION 6, ECTION 5 MADADENI HOSPITAL, VELD, VIA CRIPPLE CENTRE, TRAIGHT TURN LEFT, VIA 5 STATION PROCEED STRAIGHT TUKUSA NEW SETTLEMENT, AIGHT ENTER ALBERT ARAGE, PROCEED STRAIGHT VIA KADBRO VEHICLE TESTING CRESCENT TURN RIGHT AT ITER HARDING STREET , TURN LEFT AT KIRKLAND



transport

ROUTE TO MADADENI CHECKERS.

Department: Transport **Province of KwaZulu-Natal**



REGION: ALL

12.43 FROM KWABESTER (TURN OFF TO ISCOR), VIA HOSTEL, VIA EGESINI, RIGHT AT ROAD INTERSECTION, RIGHT AT ZENZELE T-JUNCTION (BETWEEN 4 AND 5), VIA WALL TO WALL SHOP, VIA SURGERY, VIA EZINCWADINI, VIA MAZIBUYE TESTING STATION, LEFT OF RIGHT VIA AMAJUBA COLLEGE, VIA MAGISTRATES OFFICE, VIA POLICE STATION, TURN RIGHT AT INGAGANE INTERSECTION AND ROBOT. AT KEYWAY MOORS PROCEED STRAIGHT VIA RAILWAY STATION, VIA KARBOCHEM, TURN LEFT OR ENTER N11 ROAD, TURN RIGHT AT ALLEN STREET, VIA ARBOR PARK, POLICE STATION/NEWCASTLE HIGH SCHOOL, TURN LEFT AT KIRKLAND STREET, TURN RIGHT AT VOORTREKKER STREET PROCEED ACROSS TERMINUS STREET ENTER APPROVED NEWCASTLE TAXI RANK. RETURN WITH SAME ROUTE TO MADADENI TOWNSHIP OR FROM BESTER STOP T-DISJUNCTION (ISCOR PTY LTD), TURN OFF. TURN LEFT AT EMATSHENI AMHLOPHE PROCEED STRAIGHT VIA OLD KZT DEPOT, VIA WORLD OF PRAISE CHURCH, TURN RIGHT AT T-JUNCTION, TURN LEFT AT ROBOT BEER WHOLESALE, ENTER ROAD BETWEEN SECTION 2 EAST AND SECTION 5 WEST, TURN RIGHT PROCEED ON ROAD, VIA SECTION 5, AMAJUBA COLLEGE, MAGISTRATES OFFICE AND POLICE STATION PROCEED TO INGAGANE T-JUNCTION, TURN RIGHT TO INGAGANE INTERSECTION, AT KEWWAY MOTORS (MATUKUSA) ROBOT PROCEED STRAIGHT VIA RAILWAY STATION KARBOCHEM, TURN LEFT ENTER ROAD 11 AND TURN RIGHT INTO ALLEN STREET TO NEWCASTLE. VIA ARBOR PARK TOWN HOUSES, PROCEED ON ALLEN STREET ENTER NEWCASTLE, TURN LEFT AT KIRKLAND STREET, TURN RIGHT AT VOORTREKKER STREET PROCEED ACROSS TERMINUS STREET ENTER APPROVED NEWCASTLE TAXI RANK. RETURN WITH SAME ROUTE TO MADADENI TOWNSHIP. 12 44 FROM KWAHOFINA CANAN SECTION NEW SETTLEMENT HOUSING AND THE RIVERSIDE PROCEED STRAIGHT ON ROAD BETWEEN SECTION 3 AND RIVERSIDE HOUSING AT FOUR WAY STOP PROCEED STRAIGHT VIA METHODIST CHURCH VIA SECTION 1 CLINIC AND TAXI RANK,TURN RIGHT AT SECTION 1 RANK PROCEED STRAIGHT TURN LEFT AT KWAMAVUSO CORNER HOUSE PROCEED STRAIGHT TURN LEFT AT LUTHERAN CHURCH PROCEED STRAIGHT TURN RIGHT AT EMBONGOLWENI CHURCH.VIA BP GARAGE VIA AMAJUBA DISTRICT OFFICE IKHWEZI SECTION AND VIA SAPS STATION MADADENI AT ROBOT TURN RIGHT TO INGAGANE INTERSECTION,TURN RIGHT AT THE ROBOT CROSSING INGAGANE RIVER VIA MATUKUSA NEW TOWNSHIP AT KEYWAY MOTORS (MASTUKUSA) ROBOT PROCEED STRAIGHT VIA RAILWAY STATION KARBOCHEM,TURN LEFT ENTER ROAD N'11 AND TURN RIGHT INTO ALLEN STREET TO NEWCASTLE,VIA ARBOR PARK TOWN HOUSES,PROCEED ON ALLEN STREET ENTER NEWCASTLE, TURN LEFT AT KIRKLAND STREET, TURN RIGHT AT VOORTREKKER STREET PROCEED STRAIGHT ACROSS TERMINUS STREET TAXI RANK RETURN WITH SAME ROUTE TO MADADENI TOWNSHIP.TURN RIGHT AT KEYWAY MOTORS ROBOT INTO ALBERT WESSWLS ROAD VIA EMABHODINI(NEWCASLE TEXTILE INDUSTRIES AND HEAVY ENGINEERING INDUSTRY), PROCEED STRAIGHT ENGEN GARAGE VIA FOUR WAY STOP PROCEED STRAIGHT,TURN RIGHT AT ROBOT VIA KARDBRO TESTING STATION, TURN RIGHT ENTER HARDWICK STREET, TURN LEFT AT KINGS HOTEL INTO HARDING STREET PROCEED STRAIGHT, TURN RIGHT AT BP GARAGE AND BRADROWS FURTHERS,INTO ALLEN STREET PROCEED STRAIGHT,TURN LEFT AT KIRKLANDS STREET,TURN RIGHT INTO VOORTRKKER STREET PROCEED STRAIGHT ACROSS TERMINUS STREET ENTER NEWCASTLE APPROVED TAXI RANK RETURN WITH SAME ROUTE TO MADADENI TOWNSHIP 12.45 JOBSTOWN / EMASONDEZA ROUTE. FROM KWADANISA STOP JOBSTOWN, TURN RIGHT ON ROAD D1335, VIA ZUKA TRUST FARM, TURN LEFT JOBSTOWN SCHOOL AND ISIKHALISEZWE S. PRIMARY SCHOOL, PROCEED ACROSS THEKU RIVER, VIA MASKRAAL PROCEED STRAIGHT, ENTER SECTION MADADENI, TURN RIGHT AT ISCOR HOSTEL, VIA ISCOR HOSTEL (INGQAYI HOSTEL) PROCEED STRAIGHT TURN LEFT AT EMATSHENI AMHLOPHE, TURN RIGHT AT CORNER HOUSE KWAMDLALOSE PROCEED STRAIGHT TURN LEFT SHOPRITE CHECKERS ENTER CHECKERS APPROVED TAXI RANK OFF-LOAD AND RETURN WITH SAME ROUTE TO MASONDEZA. ALTERNAIVE ROUTE FROM KWAMDLALOSE CORNER HOUSE PROCEED STRAIGHT VIA CHECKERS SHOPPING CENTER, VIA SECTION 3 CLINIC, TURN RIGHT AT ROAD INTERSECTION PROCEED STRAIGHT VIA KWASIBALI TURN LEFT AT METHODIST CHURCH PROCEED STRAIGHT VIA SECTION 1 TAXI RANK VIA EKHUZANI, VIA EMBONGOLWENI, VIA BP GARAGE, VIA IKHWEZI SECTION, VIA MADADENI POLICE STATION AT THE ROBOT TURN LEFT PROCEED STRAIGHT ENTER MAGISTRATE AND WELFARE OFFICE PARKING AND LOAD / OFFLOAD. RETURN THE SAME

		transport Department: Transport Province of KwaZulu-Natal	GAZETTE LGKZNG19-2018- AUG REGION: ALL
12.46	SIBHASH	A (KILBARCHAN).	REGION. ALL
		EWCASTLE TAXI RANK, TURN LEFT INTO TERMINUS STREET, TURN I TURN LEFT AT KIRKLAND STREET, AND TURN RIGHT AT ALLEN STR	
	ALTERNA	ATIVE.	
	STREET, ALLEN ST RETURN RETURN RETURN STRAIGH	EWCASTLE TAXI RANK, TURN RIGHT AT TERMINUS STREET, TURN L TURN LEFT AT HOSPITAL VIA PROVINCIAL HOSPITAL NEWCASTLE F IREET, PROCEED TURN RIGHT INTON11 LADYSMITH ROAD, TURN RI SAME ROUTE ACROSS N11, LEFT INTO KILBARCHEN VILLAGE, TURN SAME ROUTE TURN LEFT INTO INGAGANE ROAD, TURN LEFT TO KIL SAME ROUTE TURN LEFT, AT BUTHELEZI STREET VIA OLD POWERS IT INTO INGAGANE TOWNSHIP TURN LEFT INTO INGAGANE CLUB INT IE TOWNSHIP OFFICE RETURN WITH SAME ROUTE TO MADADENI.	RISON TURN RIGHT INTO GHT TO INDIAN VILLAGE I LEFT AT 4TH AVENUE BARCHEN GOLF CLUB TATION. PROCEED
	ALTERNA	ATIVE.	
	VOORTRI SUTHERL HOSPITA LEFT ENT KARBOCH ENTER VI TO NEWC	FROM NEWCASTLE TAXI RANK PROCEED ACROSS TERMINUS STREE EKKER STREET, TURN RIGHT AT KIRKLAND STREET, PROCEED STR JAND STREET VIA PICK N PAY SHOPPING CENTER VIA TECHNIKON S L STREET PROCEED STRAIGHT TURN RIGHT ALLEN STREET VIA AR TER N11 TURN RIGHT INTO P483 ROAD TO MADADENI, OSIZWENI AN HEM VIA KARBOCHEM PROCEED STRAIGHT VIA ROY POINT CEMETE EZIBUHLE SETTLEMENT (KNOWN AS EMPONGPONGWENI) RETURN CASTLE APPROVED TAXI RANK. ALTERNATIVE TO ROUTE 11TURN RI URN AND TURN LEFT TO VEZIBUHLE.	AIGHT TURN LEFT AT GA. TURN LEFT AT BOR PARK SUBURB, TURN D UTRECHT, TURN RIGHT ERY, PROCEED STRAIGHT WITH THE SAME ROUTE
12.47		ADADENI SHOPRITE SHOPPING CENTRE TO ALL SECTIONS WITHIN N D DROP TO AND FROM AND TURN TO MADADENI SHOPRITE SHOPPI	
12.48	-	ADADENI TAXI OWNERS RANK TO POINT WITHIN THE PROVINCE OF NG UP OR SETTING DOWN OF PASSENGERS EN ROUTE.	KZN ONLY.
12.49	LEFT ENT PROCEEL CHURCH. HOUSES TURN RIC PROCEEL HOSPITA SCHOOL, MADODA TURN LEI BLAAUBC PROCEEL AT KWAM PROCEEL OFFICE ((KWAMBH MATSHEI DEPOT. C SHOPPIN STATION	ADADENI TO OSIZWENI TOWNSHIP FROM MAGISTRATE OFFICE, MAL TER ROAD BETWEEN SECTION 2 AND MUNICIPALITY OFFICES. TURN D STRAIGHT VIA IMBONGOLWENI CHURCH, VIA KHUZANI SHOPPING . SECTIONS 1 PROCEED STRAIGHT AT FOUR WAY STOP ON ROAD B AND SECTION 3 TURN RIGHT AT KWAMABOYA. VIA EHASHINI STOP. GHT AT CHECKERS SHOPPING CENTER VIA CLINIC SECTION 3, TURN D VIA MADADENI LIBRARY, VIA BEER WHOLESALE DEPORT, VIA MAZ D STRAIGHT, AT ZENZELE SHOPPING CENTER, TURN RIGHT AND TU L ROAD BETWEEN SECTION 6 AND MADADENI HOSPITAL, TURN LEF , TURN RIGHT AT ROAD INTERSECTION (ROAD BETWEEN SECTION 6 . SHOPPING ENTERPRISE, TURN RIGHT AT MADADENI BREWERY VIA FT AT THE ROBOT ENTER ROAD TO OSIZWENI AND UTRECHT VIA NI DSCH AREA, TURN RIGHT AT EMPANGENI, TURN LEFT ENTER OSIZW D STRAIGHT VIA QHUBIMFUNDO S. P. SCHOOL AND VIA XOLANI HIGH (ASHU STOP. TURN LEFT AT MPHAZIMA RESTAURANT AND HLANGA D STRAIGHT, TURN RIGHT AT ROAD INTERSECTION VIA OSIZWENI B OSIZWENI) AND S.A.P.S. STATION, TURN LEFT PROCEED STRAIGHT IOKO (SAND SUPPLY DEPORT) VIA LONG HOMES HOUSING, TURN RIG (SAND SUPPLY DEPORT) VIA LONG HOMES HOUSING, TURN RIG (SENTER, TURN RIGHT AT KWA VILAKAZI CORNER, AND MASKO DN THE THIRD ROAD FROM KHUZANI SHOPPING CENTRE, AND MASKO ON THE THIRD ROAD FROM KHUZANI SHOPPING CENTRE, TURN RIG IG CENTER, TURN RIGHT AT KWA VILAKAZI CORNER HOUSE, VIA 5 S OSIZWENI, AND TURN RIGHT AT T.V. LIQUOR STORE. PROCEED STF JRAL AREA) VIA MILLENNIUM CASH STORE. EMPOMPINI RETURN SA IP.	I RIGHT AT BP GARAGE CENTRE VIA METHODIST ETWEEN RIVERSIDE VIA ST HOHN CHURCH, I LEFT AT CLINIC, AND IBUYE TESTING STATION. RN LEFT VIA MADADENI T AT AMAZULU HIGH AND SECTION7), VIA MOYOMUHLE TAXI RANK, NE MILE STOP, VIA ENI TOWNSHIP (SOUTH), SCHOOL. TURN RIGHT NANI SHOPPING CENTRE, USINESS ARE, VIA POST TO TOP TANK, TURN LEFT GHT AT PHASINI, TURN LEFT AT HT VIA KWAMAKHANYA TAR CENTRE AND FIRE RAIGHT VIA KAKALASPAN
12.50	TURN LEI GRAVEL I	EWCASTLE TAXI RANK EXIT WITH VORTREKKER AND TURN LEFT 34 I FT TO 31 ALLEN STREET AND TURN LEFT TO MEMEL ROAD R34 AND ROAD R722 AND TURN RIGHT R N5 AND TURN RIGHT TO MAPOI STR A TAXI RANK AND RETURN USING THE SAME ROUTE.	TURN LEFT ON THE

	Depair Trans	nsport tment: port nce of KwaZulu-Natal		GAZETTE LGKZNG19-2018- AUG REGION: ALL
12.51	NQUTHU TO LAI	DYSMITH		
	THROUGH DUNI PROCEED ALON ROBOT, TURN L	TAXI RANK, INTO AND ALONG P36 DEE ALONG VICTORIA STREET, IN IG R68, BYPASSING GLENCOE, LEI EFT INTO ILLING ROAD, AND PROG RWARDS ROUTE IN REVERSE	TO KAREL LANDMAN STREE TT INTO ALONG N11-2 TO LA	T, JOINING R68 AND DYSMITH. AT THE FIRST
12.52	MADADENI TO N	IEWCASTLE MALL.		
	TRADING STOR TO MP1 STREET STREET, PICK U RIGHT TO UNNA PASSENGERS, I BUTHELEZI ROA BHAMBATHA RO STATION, PASS P483, PASS KWA	NI TOWNSHIP IN SECTION 7 ALONG E, AND RETURN ALONG BHUNGAN , PICK AND DROP, LEFT TO UNNA P PASSENGERS, RIGHT TO MAD 9 MED STREET PICK UP PASSENGE EFT TO MR15 STREET, PICK UP P D, LEFT TO PRINCE SHINGANGE F DAD, LEFT TO DR. F MDLALOSE ST AMAJUBA DISTRICT MUNICIPALIT AMATHUKUZA, PICK AND DROP, LE O NEWCASFLE MALL RAXI RANK A	E STREET, RIGHT TO MP 1, MED STREET, PICK UP PASS (NKOSI MMJ NGUBANE), PIO RS, RIGHT TO UNNAMED ST ASSENGERS, RIGHT TO APA ROAD, PICK UP PASSENGER REET, LEFT TO AMAJUBA RO OFFICES, RIGHT TO DR. M FT TO N11, RIGHT TO ALLEI	PICK AND DROP, RIGHT SENGERS, RIGHT TO MM1 CK UP PASSENGERS, REET, PICK UP ARINCE MANGOSUTHU S, RIGHT TO NKOSI DAD, PASS BP PETROL ANDELA ROAD, RIGHT TO N STREET, LEFT TO OAK

		transport Department: Transport Province of KwaZulu-Natal			GAZETTE LGKZNG19-2018- AUG REGION: ALL
1)	Application I	Number: APP0102337	2)	Gazette Number: LGP	KZNG19-2018-AUG
3)	Applicant: B ID NO. 64041 Association:		4)	Applicant Address: 165 SELFISH RD NEWLANDS EAST, DI KWA ZULU NATAL 4037	URBAN
5)	Existing Lice ID NO. NOT /	ence Holder: NOT APPLICABLE APPLICABLE	6)	Existing Licence Hole NOT APPLICABLE	der Address:
7)	Type of appl	ication: NEW OPERATING LICENCE	8)	Operating Licence N	umber: LKNKZN0130590
9)	Vehicle Type	: MINIBUS	10)	1 X 15 (SEATED) + 0	(STANDING)
11)	Region: GRE	ATER NORTH			
12.1					Umgeni Road (proceed to nto Warwick Avenue into p no forward leg along e Inner Circle Routes within eft into Inanda Road (M21) s in 1.1 above. I eft into Inanda Road end points as in 1.1 g the N2 left into the N3 road Taxi Rank or into ast Road into Umgeni Road ht into Stanger Street left t and proceed to Soldier's and proceed to Centenary
12.2	2.1 From t Routes 1 t KwaMash Umgeni R proceed to 2.2 from tt the M13 ri Street. 2.3 From t right into C Chelsea A into Kyala	tuzuma to Pinetown he starting point on Ithendele Drive near Kwan to 4 within Ntuzuma Township along Ithendele u Highway (M25) turn right into the N2 along th oad (M19) into St Johns Avenue right into Old the end point on Hill Street. The starting point above along the routes indicat ght into Old Main Road right into Moodie Stree the starting point above along the routes indica Dtto Volek Road left into Shepstone Road left in venue left into Escom Road right into Old Main Road right into Old Main Road right into Malcolm Roa Road right into Moodie Street right into Hill Stree	Drive I Main F ed abo t right ted ab nto Re n Road ad left	eft into Ntuzuma Acced eft into Inanda Road (M Road left into Moodie str ove right into the N2 alor into Hill Street and proc ove right into Umgeni R gent street right into Cho I right into Trafford Road into Albert road left into	d Road right into 21) Off Ramp right into reet right into Hill Street and ng the N2 into the N3 into reed to the end point on Hill toad (M19) along the M19 elsea Avenue left into d left into Hillclimb Road left Alexander Road left into
12.3	From the s Routes 1 t KwaMash Wick Stree 3.1 Alterna Along the	tuzuma to Verulam starting point (Ithendele Drive Taxi Rank)near H to 4 within Ntuzuma Township along Ithendele u Highway (M25) along the M25 left into R102 et left into Ireland Street and proceed to an app ative Route same route above into Ntuzuma Access Road and proceed to Verulam as per the above rout	Drive I pass V proved into In	eft into Ntuzuma Access White house Shopping C Taxi Rank on Ireland S dustrial Park Road left i	s Road right into Centre along R102 right into treet. nto Phoenix Highway left

		transport Department: Transport Province of KwaZulu-Natal		GAZETTE LGKZNG19-2018- AUG REGION: ALL
12.4	From the s Routes 1 t Road left i Tanager V Road left i ALTERNA	o 4 within Ntuzuma Township a nto Phoenix Highway right into Vay right into Lagoon Drive righ nto Umgeni Road left into Umg TIVE ROUTE Along the M25 le	axi Rank)near Kwanozaza shopping Cent along Ithendele Drive left into Ntuzuma Ac into M41 left into Umhlanga Rocks Drive t into Light House Road left into an on rar eni Road and proceed to the rank (s) as p eft into the N2 right into the M41 and proce	ccess Road into Industrial park into Lighthouse Road left into mp to the M4 right into Argyle per any of the routes (1.1 to 1.5)
12.5	5.1 From S Road into Ithendele 5.2 From C Road into above. 5.3 (From Centenary	KwaMashu Highway (M25) left drive and proceed to Ntuzuma Centenary Road Taxi Rank righ North Coast Road into KwaMa Soldier's Way Taxi Rank right Road taxi Rank right into mark	ey (s) to Field Street into Albert Street into Umg into Ntuzuma Access Road along Ntuzun along any of the Inner Cirle Routes within t into Market Road left into Alice Street le shu Highway (M25) and proceed to the er nto Field Street left into Leopold Street into set Road right into Leopold Street into Car shu Highway (M25) and proceed to the er	na Access Road right into Ntuzuma. ft into Albert Street into Umgeni nd point along Routes in 5.1 to Canongate Road or from nongate Road) into the Western
12.6		CIRCLE RN ROUTES		
	From Kwa	Mashu Main Taxi Rank on Mal	andela Road, into Bhejane Road, left into ites within Ntuzuma and to the rank on Ith	Nyala Road, into Ithendele lendele Drive near Bhekuzulu
	6.1.1 ALT	ERNATIVE ROUTE		
	Grove, intelle	o Ingcebo Drive, right into Ibhu	andela Road, into Bhejane Road, left into cu Drive, right into Umbhalane, right into Il Circle Routes within Ntuzuma Take-Out a	hobhe Avenue, left into
	6.2. BEST	ER'S TAXI RANK TO NTUZUN	<i>I</i> A	
	proce		uzuma Access Road, right into Ithendele I ute(s) 1 to 4 above, and to the end point o Taxi Rank.	
	6.3. KWA	MASHU CROSSROADS TO N	ſUZUMA	
	Highw to any	ay (M25), left into Ntuzuma Ac	nk, left into Malandela Road, left into Kwa cess Road, right into Ithendele Drive and to 4 above, until the end point on Ithendel	proceed

		24	4	0 4 7 5 7 5		
2	E.		transport			GAZETTE
2	2	S.P.	Department: Transport			LGKZNG19-2018- AUG
	SANSING SANS	RE SHORE	Province of KwaZulu-Natal			REGION: ALL
1)	Ap	plication N	lumber: APP0102338	2)	Gazette Number: LG	KZNG19-2018-AUG
3)	ID	plicant: JN NO. 73030 sociation:	NDLELA 50708081 CLARE ESTATE TAXI ASSOCIATION	4)	Applicant Address: 4 LAND GATE PLACE SOUTHGATE MALL. DURBAN, KWA ZULU KWA-ZULU NATAL 4068	PHOENIX
5)			nce Holder: NOT APPLICABLE APPLICABLE	6)	Existing Licence Hol NOT APPLICABLE	der Address:
7)	Ту	pe of appli	cation: NEW OPERATING LICENCE	8)	Operating Licence N	umber: LKNKZN0146536
9)	Ve	hicle Type	: MINIBUS	10)	1 X 15 (SEATED) + 0	(STANDING)
11)	Re	gion: DUR	BAN CENTRAL			
12.1					Pine Street, right Albert Warwick Avenue, urn left ry Road West, turn around	
		turn right F into N3/ W	section of Quarry Road West and Spencer S Foreman Road, Circle around Foreman Road estern Freeway, turn left into Old Dutch Road nto Warwick Avenue, turn left into Etna Road	and tui d, turn r	rn right onto Clare Road ight into Market Road ,	, into Randles Road, left Turn right Leopold Street,
12.2	2	2. RETUR	N TRIP			
		From Approved Taxi Rank Etna Lane, turn left Warwick Avenue, turn right Alice Street, turn right Soldiers Way, turn right Leopold Street into Cannongate Road, right to join N3 / Western Freeway, from the N3 drive backwards as detailed in the forward trip				
		NO PICKI COPLEY I "« NO PIC	TIONS ¡V CLARE ESTATE TAXI ASSOCIAT NG UP OF PASSENGERS ON THE FORWA DRIVE AND RANDLES DRIVE. KING UP OF PASSENGERS ON RETURN J DLES ROAD.	ARD JC		
1		1				

			transport Department: Transport Province of KwaZulu-Natal		GAZETTE LGKZNG19-2018- AUG REGION: ALL
1)	Ар	plication N	Number: APP0102356	2)	Gazette Number: LGKZNG19-2018-AUG
3)	ĪD	plicant: JN NO. 73030 sociation:		4)	Applicant Address: 4 LAND GATE PLACE SOUTHGATE MALL. PHOENIX DURBAN, KWA ZULU NATAL KWA-ZULU NATAL 4068
5)			nce Holder: NOT APPLICABLE APPLICABLE	6)	Existing Licence Holder Address: NOT APPLICABLE
7)	Ту	pe of appli	cation: NEW OPERATING LICENCE	8)	Operating Licence Number: LKNKZN0143508
9)	Ve	hicle Type	: MINIBUS	10)	1 X 12 (SEATED) + 0 (STANDING)
11)	Re	gion: DUR	BAN CENTRAL		
12.1	,				Soldiers WAY, left into Pine Street, right Albert old Street, turn right into Warwick Avenue, urn left re Road, turn Left Quarry Road West, turn around urn right O'Flaherty Road becoming Clare Road, rn right onto Clare Road, into Randles Road, left ight into Market Road, Turn right Leopold Street,
12.2	2	2. RETUR	N TRIP		
	 2. RETURN TRIP From Approved Taxi Rank Etna Lane, turn left Warwick Avenue, turn right Alice Street, turn right Soldiers Way, turn right Leopold Street into Cannongate Road, right to join N3 / Western Freeway, from the N3 drive backwards as detailed in the forward trip RESTRICTIONS ¡V CLARE ESTATE TAXI ASSOCIATION NO PICKING UP OF PASSENGERS ON THE FORWARD JOURNEY AT THE CORNER OF STANLEY COPLEY DRIVE AND RANDLES DRIVE. "« NO PICKING UP OF PASSENGERS ON RETURN JOURNEY AT THE CORNER STANLEY COPLEY DRIVE AND RANDLES ROAD. 				

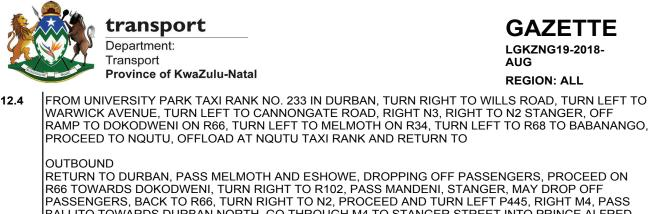
			transport Department:		_	AZETTE KZNG19-2018-
4	CERSISING A		Transport Province of KwaZulu-Natal		AU	G GION: ALL
1)	Ap	plication N	lumber: APP0102358	2)	Gazette Number: LGKZN	
3)	Ap ID	plicant: NI NO. 55072 sociation:	M MAZIBUKO	4)	Applicant Address: 16 GILLISTS WESGRIDGE MAYVILLE DURBAN KWA-ZULU NATAL 4091	
5)			nce Holder: NOT APPLICABLE APPLICABLE	6)	Existing Licence Holder NOT APPLICABLE	Address:
7)			cation: NEW OPERATING LICENCE	8)	Operating Licence Numb	
9)		hicle Type		10)	1 X 15 (SEATED) + 0 (ST	ANDING)
11) 12.1		<u> </u>	BAN CENTRAL IVERSITY PARK TAXI RANK NO. 233 IN DUI			
		WARWICH RAMP TO STRAIGH ^T OUTBOUN RETURN ^T RIGHT TO TO N2, TU TO STANG TO LEOPO MARKET, UNIVERSI	AVENUE, TURN LEFT TO CANNONGATE F DOKODWENI ON R66, TURN LEFT TO MEL TO NKANDLA ON R226, TURN LEFT TO P ND TO DURBAN, PASS MELMOTH, ESHOWE, P R102, PASS MANDENI, STANGER, DROPP RN LEFT P445, RIGHT TO M4, PASS BALLI GER STREET INTO PRINCE ALFRED STREE DLD STREET, LEFT TO MARKET ROAD, RIG RIGHT AGAIN INTO SERVICE ROAD, INTO TY PARK TAXI RANK IN DURBAN	ROAD, MOTH 50/3 T ING C ING C TO TC ET, TU SHT IN UNIVE	RIGHT N3, RIGHT TO N2 ON R34, TURN TO R68 A ONKANDLA TAXI RANK ED ON R66 TOWARDS D0 FF PASSENGERS, BACK WARDS DURBAN NORTH RN RIGHT TO ORDINANC TO A SERVICE ROAD BEI RSITY AVENUE, TURN R	STANGER, OFF AND PROCEED OKODWENI, TURN TO R66,TURN RIGHT I, GO THROUGH M4 E ROAD, PROCEED HIND ENGLISH IGHT INTO
12.2		WARWICH PIETERM/ ESTCOUF STREET, I ESTCOUF ALTERNA AT MOOI-I AND TURI MOOI-RIV AIRODRO ALEXAND OUTBOUN FROM ES STREET, TURN LEF	RIVER TURN LEFT TO MOOI-RIVER OFF RAN N RIGHT TOWARDS MOOI RIVER R103, PAS ER, PROCEED ON OLD MAIN ROAD TO ES ME, TURN RIGHT ON R103 TO ESTCOURT, ER STREET, TURN LEFT TO ESTCOURT TA	ROAD ZA, PR N RIG NDER NDER SS EN TCOU LORN AXI RA XAND LEFT I , PASS	, PROCEED TO N3, TOWA OCEED TO ESTCOURT O HT PASS MIDWAY RTI OI STREET IN ESTCOURT, T GEN GARAGE, OFFLOAD RT, PASS WILLOWGRANG IE STREET, HARDING ST NK AND RETURN TO DUF ER STREET, TURN RIGHT NTO LORNE STREET, PRO 6 HOWICK, DROPPING CA	ARDS ON N3, TURN LEFT ON N R103 TO LORNE URN LEFT TO LGATE, TURN LEFT PASSENGERS AT GE, PASS REET, TURN LEFT TO RBAN TINTO HARDING OCEED ON R103, AN BE DONE, LEFT TO
12.3		FROM UN	TO BERGVILLE. IIVERSITY PARK, LEFT WARWICK AVENUE ON STRAIGHT TO BERGVILLE, WEST STRE			

GAZETTE

LGKZNG19-2018-

REGION: ALL

AUG



RETURN TO DURBAN, PASS MELMOTH AND ESHOWE, DROPPING OFF PASSENGERS, PROCEED ON R66 TOWARDS DOKODWENI, TURN RIGHT TO R102, PASS MANDENI, STANGER, MAY DROP OFF PASSENGERS, BACK TO R66, TURN RIGHT TO N2, PROCEED AND TURN LEFT P445, RIGHT M4, PASS BALLITO TOWARDS DURBAN NORTH, GO THROUGH M4 TO STANGER STREET INTO PRINCE ALFRED STREET, TURN RIGHT TO ORDINANCE ROAD, PROCEED TO LEOPOLD STREET, TURN LEFT TO MARKET ROAD, RIGHT INTO A SERVICE ROAD, BEHIND ENGLISH MARKET, RIGHT AGAIN INTO A SERVICE ROAD INTO UNIVERSITY AVENUE, TURN RIGHT INTO UNIVERSITY PARK TAXI RANK IN DURBAN

		transport Department: Transport Province of KwaZulu-Natal		GAZETTE LGKZNG19-2018- AUG REGION: ALL
1)	Application N	Number: APP0102359	2)	Gazette Number: LGKZNG19-2018-AUG
3)	Applicant: M ID NO. 79102 Association:		4)	Applicant Address: 197 WATSONIA ROAD BLUFF 4052
5)	Existing Lice ID NO. 74042	ence Holder: M MPANZA 75289087	6)	Existing Licence Holder Address: 1136 SECTION A FOLWENI T/SHIP, ISIPINGO KWA ZULU NATAL 4110
7)	Type of appli	cation: NORMAL TRANSFER	8)	Operating Licence Number: LGKZN1403000863
9)	Vehicle Type	: MINIBUS	10)	1 X 15 (SEATED) + 0 (STANDING)
11)	Region: GRE	ATER NORTH		
12.1	INTO BOX LAKE RO/ STEEPLE INTO SMI COAST R QUEEN S AVENUE (RIGHT IN NO. 111) / WAY, RIG RIGHT IN GREY STI NORTH C MAHOGA FIELD CR INANDA F LEFT INTO SMITHFIE PARK ST/ ROSARY	WOOD PLACE, RIGHT INTO MAYNARD RO AD, INTO MYHILL ROAD, INTO GUM TREE F ROAD, INTO TEMPLE ROAD, RETURN ALC THFIELD ROAD, INTO KENVILLE ROAD, LEI OAD, PASS CONNAUGHT BRIDGE, INTO UI TREET, RIGHT INTO RUSSELL STREET, LE (DROP OFF POINT, RIGHT INTO ALICE STR TO ALICE STREET, AND PROCEED TO THE AND RETURN AS FOLLOWS:FROM RANK N HT INTO LEOPOLD STREET, RIGHT INTO V TO ALICE STREET, LEFT INTO ALICE STR REET, LEFT INTO ALICE STREET, LEFT INTO OAST ROAD, LEFT INTO INANDA, LEFT INT NY FIELD WAY, LEFT INTO ASH FIELD AVE ESCENT, LEFT INTO INANDA ROAD, RIGHT ROAD, LEFT INTO SEA COW LAKE ROAD, IN O BOXWOOD PLACE AND RETURN INTO M	AD, LE ROAD, DNG TE FT INT MNGE FT INT EET A E END O. 111 VARW REET, TO ALE TO WIL NUE, I TO ALE TO WIL NUE, I TO TO TO YHILL TO RC ION RE	LEFT INTO BEATRICE STREET, LEFT INTO BERT STREET, INTO UMGENI ROAD, INTO LLOW FIELD CRESCENT, RIGHT INTO LEFT INTO PALMFIELD, RIGHT INTO WILLOW O PETER ROAD AND RETURN, LEFT INTO OHANNA ROAD, RIGHT INTO MAYNARD ROAD, ROAD, INTO GUM TREE ROAD, LEFT INTO OSARY ROAD, LEFT INTO MIMOSA ROAD, INTO ROAD, INTO MIMOSA ROAD, RIGHT INTO

			transport Department: Transport Province of KwaZulu-Natal		GAZETTE LGKZNG19-2018- AUG REGION: ALL
1)	Ар	plication N	lumber: APP0102361	2)	Gazette Number: LGKZNG19-2018-AUG
	ID As	NO . 79102	KWAMNYANDU TAXI OWNERS	4)	Applicant Address: 197 WATSONIA ROAD BLUFF 4052
5)		i sting Lice NO. 75112	nce Holder: MR MPANZA 65856087	6)	Existing Licence Holder Address: BB 84 UMLAZI PO UMLAZI UMLAZI 4031
7)	Ту	pe of appli	cation: NORMAL TRANSFER	8)	Operating Licence Number: LGKZN1203000090
9)	Ve	hicle Type	: MINIBUS	10)	1 X 13 (SEATED) + 0 (STANDING)
11)	Re	gion: NING	GIZMU 2		
12.1		RETURN A ROAD, TU INTO MR6	ALONG ROAD 2456, RIGHT INTO ROAD RN INTO (MR60), UMBUMBULU ROAD 0, RIGHT INTO ROAD 2103 U SECTION	2403, RIG TO Y SEC , TURN LE	INTO ROAD 2456 INTO ROAD 2474 AND GHT INTO 107159, RIGHT INTO SOUTH SPINAL TION PHILANI AREA AND RETURN, TURN LEFT EFT INTO ROAD 2108, RIGHT INTO MAYIBUYE YIBUYE DRIVE AND PROCEED AS PER ROUTE
12.2		TURN RIG	HT INTO UMDLEBE ROAD, RIGHT INTO) BANANA	IBUYE DRIVE, TURN RIGHT INTO ROAD 1603, A ROAD, LEFT JOIN UMDLEBE ROAD, RIGHT RIGHT, JOIN MANGOSUTHU HIGHWAY AND
12.3		GROVE, T INTO BOY	URN RIGHT INTO BHUBESI PLACE AA,	TURN RIG	MELNANE ROAD, TURN RIGHT INTO DINIZULU GHT INTO NGWENYA GROVE, TURN RIGHT D, LEFT INTO SOUTH SPINAL ROAD AND
12.4		RIGHT INT STREET, ^T JEQE LN, LEFT INT(TO SOUTH SPINAL ROAD TO CC SECTI TURN INTO SHAKA CIRCLE (BB). TURN TURN RIGHT INTO MAFUKUZELA STRE D MNYANDU ROAD, TURN RIGHT INTO	ON, SOUT RIGHT IN EET, TURN NANDI RC	INTO CHICAGO CRESCENT AA AND RETURN TH SPINAL ROAD, TURN INTO BHAMBATHA ITO BHAMBATHA STREET, TURN LEFT INTO N LEFT INTO MSQHOBOZA CRESCENT, TURN OAD, LEFT INTO MAFUKUZELA STREET, RIGHT OCEED AND PROCEED AS PER ROUTE 5.



transport

GAZETTE LGKZNG19-2018-

REGION: ALL

AUG

Transport Province of KwaZulu-Natal

12.5 5.1. FROM Z RANK, JOIN SOUTH SPINAL ROAD, LEFT INTO ROAD 2631 INTO KING SENZANGAKHONA CLOSE AND RETURN RIGHT INTO SOUTH SPINAL ROAD, TURN RIGHT INTO ROAD 2403, INTO MAYIBUYE STREET, TURN LEFT INTO PHAMBILI ROAD, P SECTION, TURN RIGHT INTO MAYIBUYE DRIVE, TURN LEFT INTO ROAD 421 AND JOIN MANGOSUTHU HIGHWAY, V ROBOT, PASS EZIMBUZINI, PASS MSHIYENI HOSPITAL, PASS REUNION, JOIN M30, JOIN M4 FREEWAY TO DURBAN INTO WEST STREET TO POINT ROAD, TURN LEFT INTO FIELD STREET, TURN LEFT INTO PINE STREET, ALONG KINGSGATE TO MARKET, TO RANK 101/50 AND RETURN ALONG THE SAME ROUTE IN REVERSE. 5.2. FROM Z RANK JOIN MKHIWANE STREET, LEFT INTOMAYIBUYE DRIVE, TURN RIGHT INTO ROAD 1603, INTOEPHRAIM MDALA INTO MAPHUMULO ROAD, RIGHT INTOMANGOSUTHU HIGHWAY TO SOUTH COAST ROAD PASS WEMA, MOBENI, CLAIRWOOD, LEFT INTO EDWIN SWALES VCDRIVE RIGHT INTO SARNIA ROAD, INTO UMBILO ROAD, RIGHTINTO BEREA ROAD, LEFT INTO WARWICK AVENUE, RIGHT INTO ALICE STREET, RIGHT INTO MARKET ROAD AND PROCEED TO MARKET RANK 101/50, AND RETURN. 5.3. FROM MANGOSUTHU HIGHWAY, RIGHT INTO ROAD NO.12 AND PROCEED TURNING LEFT INTO EZIMBUZINI TAXI RANK OR PROCEED JOINING OLD SOUTH COAST ROAD, RIGHT INTO SOUTH COAST ROAD, PROCEED TO JOIN M4 INKOSI ALBERTLUTHULI FREEWAY AND PROCEED TO RANK 101/50. 5.4. FROM MANGOSUTHU HIGHWAY TURN LEFT INTO OFF RAMP "TO MSHIYENI HOSPITAL AND TURNING LEFT INTO AN ONRAMP TO MANGOSUTHU HIGHWAY INTO SOUTH COAST ROAD AND PROCEED TO THE M4 (INKOSI ALBERT LUTHULI FREEWAY). LEFT INTO MOORE ROAD OFF RAMP INTO WARWICK AVENUE, RIGHT INTO ALICE STREET, RIGHT INTO MARKET ROAD AND PROCEED TO RANK 101/50 ON MARKET ROAD. ALTERNATIVE 5.5. FROM M4 RIGHT INTO WEST STREET INTO POINT ROAD, RIGHT "INTO BAY TERRACE, RIGHT INTO STANGER STREET, LEFT INTO ORDNANCE ROAD, INTO LEOPARD STREET, INTO WARWICK AVENUE, RIGHT INTO ALICE STREET, RIGHT INTO MARKET ROAD AND PROCEED TO RANK 101/50 ON MARKET ROAD AND RETURN SUBSTANTIALLY ALONG THE SAME ROUTE IN REVERSE. 5.6. FROM M4 LEFT INTO MOORE ROAD OFF RAMP INTO WARWICK "AVENUE, RIGHT INTO ALICE STREET, RIGHT INTO GREYSTREET, RIGHT INTO QUEEN STREET AND PROCEED TO RANK ON QUEEN OUTSIDE THE CATHEDRAL, RANK 101 AND RETURN SUBSTANTIALLY ALONG THE SAME ROUTE IN REVERSE.

		transport Department: Transport		GAZETTE LGKZNG19-2018-
-	STATE SAUTE	Province of KwaZulu-Natal		AUG REGION: ALL
1)	Application	Number: APP0102366	2)	Gazette Number: LGKZNG19-2018-AUG
3)	Applicant: N ID NO. 45110 Association: ASSOC.		4)	Applicant Address: PO BOX 436 NQUTHU KWAZULU-NATAL 3135
5)		ence Holder: NOT APPLICABLE APPLICABLE	6)	Existing Licence Holder Address: NOT APPLICABLE
7)	Type of appl	ication: NEW OPERATING LICENCE	8)	Operating Licence Number: LGKZN0203000212
9)	Vehicle Type	e: MINIBUS	10)	1 X 15 (SEATED) + 0 (STANDING)
11)		ZINYATHI		
12.1	1. PASSE STOPS, V 2. ON TH DUNDEE LEAVING 3. ON TH MAGISTE 4. ENTRY WRITTEN BEFORE 5. WITHO ROUTE, A OF PASS SUPPLIE 6. AT RA ACCOMM HOLD EL 7. RANK I OF ALL R PARTICU 8. THE VE LIABILITY 9. THE AL HAS BEE IT TRANS HAVING F	WHICH SHALL EXCLUDE BUS STOPS. E INBOUND TRIP TO DURBAN, PIETERMAR , LADYSMITH, AND JOHANNESBURG NO PA THE MAGISTERIAL OF NQUTHU UNTIL REA E RETURN TRIP TO NQUTHU, NO PASSENG RIAL DISTRICT OF NQUTHU. OR RANKING ON PRIVATE PROPERTY IS IPERMISSION OF THE LANDLORD, A COPY UPLIFTING THE OPERATING LICENCE UT HAVING ENTERED INTO AN AGREEMEN AS CONTEMPLATED BY SECTION 88 (2) (B) ENGERS ON SUCH ROUTE IS NOT PERMIT D TO THE BOARD. NKS, WHETHER ON-STREET OR OFF-STRE IODATED IN THE DEMARCATED AREA MAY SEWHERE AT DESIGNATED HOLDING ARR PERMITS OR LETTERS OF AUTHORITY MU CANKS IN MUNICIPAL ARREARS, IN PARTIC LAR IN RESPECT OF INTER-PROVINCIAL D EHICLE MUST BE COVERED BY MOTOR VE INSURANCE. LUCATION OF ANY ROUTE OR PORTION (C N APPROVED AND ALLOCATED IN GOOD F SPIRE THAT THE ROUTE OR PORTION THE BEEN APPROVED BASED ON INCORRECT (ITZBU ASSEN ACHIN GERS NOT P OF W OF W OF AC TED. / EET, O COCCI EARS ST BE ULAR DESTIN HICLE DF HE AITH / REOF DR FA	IGERS MAY BE PICKED UP ON ROUTE FROM IG THE DESTINATION RANK. MAY BE SET DOWN UNTIL REACHING THE PERMITTED WITHOUT THE HICH MUST BE SUPPLIED TO THE BOARD ITH THE OTHER OPERATORS ON A COMMON CT 22 OF 2000, PICKING UP OR SETTING DOWN A COPY OF SUCH AGREEMENT MUST BE NLY THE TAXIS THAT CAN BE UPY THE TAXIS THAT CAN BE UPY THE RANK, EXCESS VEHICLES MUST PRODUCED WHEN UPLIFTING, IN RESPECT MAJOR TOWNS AND CITIES AND IN IATIONS.
12.2	FROM GF	3OARD FOR CORRECTION. RACE SUB RANK, INTO AND ALONG P54, IN DE MINE AND RETURN.	TO R3	4, RIGHT INTO P251 AND PROCEED TO
12.3		RACE SUB RANK, INTO AND ALONG P54, IN DE MINE AND RETURN.	TO R3	34, RIGHT INTO P251 AND PROCEED TO
12.4				
12.5	FROM NO (P41),INT ROBOT T	QUTHU TAXI RANK INTO AND ALONG INTO O R37,LEFT INTO N11 AND PROCEED TO N URN LEFT AND RIGHT TO NEWCASTLE TA D ROUTE IN REVERSE.	AND A	ALONG P54 TO BLOOD RIVER,INTO R34 ASTLE,INTO ALLEN STREET AT THE LAST

		transport Department: Transport Province of KwaZulu-Natal		GAZETTE LGKZNG19-2018- AUG REGION: ALL
12.6		S R9 PICKING UP AND DROPP	NK ALONG P54,TURN OFF AT MASON NG OFF EN ROUTE AND RETURN AL	
12.7	NQUTHU	TO VRYHEID		
	R9,PROC VRYHEID VRYHEID	EED ALONG MONDLO/GOBINS AND MELMOTH ROADS WHIC	URN OFF AT MASONDO CROSSING IMBI WHICH BECOMES R14 AND PRO H BECOMES R43 AND PROCEED TO RIGHT AND SHORT LEFT VRYHEID TA RSE.	DCEED TO JUNCTION OF UTRECHT STREET IN
12.8	NQUTHU	TO NKANDLA		
			LONG R68 TO FORT LOUIS,INTO AND ALONG THE FORWARD ROUTE IN RE	
12.9	DUNDEE BY PASS PIENAAR ALONG B AND BALF TAXI RAN PROCEEL	ALONG VICTORIA STREET, IN NEWCASTLE AND PROCEEDIN STREET (R543) INTO AND ALC OTHA STREET, LOMBARD STR FOUR TOWARDS HEIDELBERG IK AND PROCEED INTO AND A	ED TO MNYANDU CROSSING TURN L TO KAREL LANDMAN, JOINING R68, R NG THROUGH VOLKRUST ALONG JOU ONG R23 TO STANDERTON, PASSING REET, KROG STREET INTO R23 BY PA G, TURN RIGHT INTO N3, PROCEED D LONG N17 TO GERMISTON TAXI RAN ONG N12, PEASE ROAD INTO BARA C RWARD ROUTE IN REVERSE.	RIGHT INTO AND LONG N11, UBERT STREET INTO DAN THROUGH STANDERTON, ASSING GREYLINGSTAD IRECT INTO VOSLOORUS K, OFF LOADING ONLY AND
12.10		OUTU TAXI RANK INTO R34 TO DAS IN ROUTE 1 ABOVE.	BLOODRIVER, BYPASSING UTRECHT	F,RIGHT INTO N11 AND
12.11	KWALINI '	TURN LEFT INTO AND ALONG	SAME ROUTE AS IN 3ABOVE,UP TO R34,WHICH BECOMES MAIN ROAD A THE FORWARD ROUTE IN REVERSE.	
12.12	FROM NG	REET INTO DUNDEE TAXI RAM	INTO R68, LEFT INTO R33 INTO VICT NK AND RETURN TO NQUTHU ALONG	
12.13			ENI TAXI RANK ALONG MAIN ROAD (F CKING UP AND SETTING DOWN PAS	
12.14	ROAD CR STREET,L	OSSING WHICH IS R17, TURN	EFT INTO R48(P59-4) AND PROCEED LEFT INTO R34 AND PROCEED INTO ND TURN LEFT INTO VRYHEID TAXI I	AND ALONG EAST
12.15	NQUTHU	TO ULUNDI		
	TURN LEF RIGHT IN PASSENG	FT TO GRAVEL ROAD P432 DO TO AND R34, LEFT INTO AND A GERS ALONG THE FORWARD F	TAXI RANK PROCEED ALONG R68 TO WN TO A T-JUNCTION FROM VRYHEI ALONG R66 INTO ULUNDI TAXI RANK ROUTE IN RESERVE.	ID TO MELMOTH (R34)
12.16	NQUTHU	TO LADYSMITH		
	THROUGI PROCEEL ROBOT, T	H DUNDEE ALONG VICTORIA S D ALONG R68, BYPASSING GLI	ALONG P36/1 (R68), LEFT INTO R33 T GTREET, INTO KAREL LANDMAN STRI ENCOE, LEFT INTO ALONG N11-2 TO , AND PROCEEDS TO ILLING ROAD T, /ERSE	EET, JOINING R68 AND LADYSMITH. AT THE FIRST

	transport Department: Transport Province of KwaZulu-Natal	GAZETTE LGKZNG19-2018- AUG REGION: ALL
12.17	NQUTHU TO PIETERMARITZBURG	
	FROM NQUTHU TAXI RANK PROCEED AS PER ROUTE 3 PIETERMARITZBURG VIA DUNDEE VIA WHICH BECOMES AT THE FIRST TRAFFIC LIGHT INTO AND ALONG R44 INT COLENSO INTO N3 AND PROCEED DIRECT TO PIETERM LEFT INTO THE CHURCH STREET OFF-RAMP, RIGHT INT APPROVED TAXI RANK OFF CHURCH STREET AND RET REVERSE.	S R33/R68 VIA GLENCOE R1YSMITH TURN LEFT TO P325 BECOMING P544,INTO R103 BYPASSING ARITZBURG. ENTERING PIETERMARITZBURG TO CHURCH STREET AND PROCEEDS INTO THE
12.18	FROM NQUTHU TAXI RANK INTO AND ALONG R68 AND KWABALOYI QHUDENI AND RETURN TO NQUTHU WITH	
12.19	FROM SIBONGILE ALONG L1993 INTO R68 AND PROCEE	D INTO NQUTHU TAXI RANK AND RETURN.
12.20	FROM MABULULWANE SUB TAXI RANK INTO AND ALON TAXI RANK AND RETURN.	G D1297 INTO R68 AND PROCEED TO NQUTHU
12.21	FROM KWAMBATHA TRADING STORE INTO AND ALONG NQUTHU TAXI RANK AND RETURN ALONG THE FORWAR	
12.22	FROM AUGUSTINE'S SCHOOL INTO AND ALONG D1361, TAXI RANK AND RETURN ALONG THE FORWARD ROUT	
12.23	FROM SILUTSHANA SUB RANK INTO AND ALONG R68 TO THE FORWARD ROUTE IN RESERVE	O NQUTHU TAXI RANK AND RETURN ALONG
12.24	FROM HLATHI DAM SUB RANK INTO AND ALONG R68 TO FORWARD ROUTE IN RESERVE.) NQUTHU TAXI RANK AND RETURN ALONG THE
12.25	FROM ISANDLWANA SUB RANK INTO AND ALONG P58,T NQUTHU TAXI RANK AND RETURN ALONG THE FORWA	
12.26	FROM NCEPHENI SUB TAXI RANK INTO AND ALONG P58 TAXI RANK AND RETURN ALONG THE FORWARD ROUT	
12.27	FROM MABULULWANE SUB TAXI RANK INTO AND ALON TAXI RANK AND RETURN.	G D1297 INTO R68 AND PROCEED TO NQUTHU
12.28	FROM HLAZAKAZI SUB TAXI RANK INTO AND ALONG D1 RANK AND RETURN.	362, INTO R68 AND PROCEED TO NQUTHU TAXI
12.29	FROM MBOKODWE TO NQUTHU INTO AND ALONG L199 AND RETURN.	2, INTO R68 PROCEED TO NQUTHU TAXI RANK
12.30	FROM GRACE SUB RANK INTO AND ALONG P53 TO NQL	
12.31	FROM GRACE SUB RANK TO MONDLO ALONG P411 AND) RETURN.
12.32	FROM GRACE SUB RANK TO DUNDEE, INTO AND ALONG INTO VICTORIA STREET, RIGHT INTO SMITH STREET, IN	
12.33	FROM GRACE SUB RANK TO VRYHEID, INTO AND ALON KERK –CHURCH STREET, TO THE VRYHEID TAXI RANK	
12.34	FROM GRACE SUB RANK TO KINGSLEY, INTO AND ALOI P33, LEFT INTO KINGSLEY, INTO AN APPROVED TAXI RA	
12.35	FROM GRACE SUB TAXI RANK, INTO AND ALONG P54, I LEFT INTO UTRECHT TAXI RANK AND RETURN.	NTO R34 (P41), AND PROCEED TO UTRECHT,

		transport Department: Transport Province of KwaZulu-Natal		GAZETT LGKZNG19-2018- AUG REGION: ALL	
1)	Application	Number: APP0102382	2)	Gazette Number: LGKZNG19-2018-AUG	6
	ID NO. 580	JT MDADANE 6145936089 n: NTUZUMA A&B TAXI OWNERS ION	4)	Applicant Address: 8 CONWAY ROAD BEREA WEST WESTVILLE KWA-ZULU NATAL 3605	
5)	Existing Li ID NO. NO	cence Holder: NOT APPLICABLE I APPLICABLE	6)	Existing Licence Holder Address: NOT APPLICABLE	
7)	Type of ap	plication: NEW OPERATING LICENCE	8)	Operating Licence Number: NOTAVAIL	ABLE
	-	pe: MINIBUS	10)	1 X 15 (SEATED) + 0 (STANDING)	
11) 12.1		REATER NORTH N TO NTUZUMA A & B:			
	2.1. FR((R102), 2.2. INT OFF-RA LEFT IN EXPRES MPANG AND RE AND RE ANY OF 2.3. FR(AND PF NB: ALL	N ROUTE : DM RANK 251 B INTO AND ALONG FIELD STR INTO NORTH COAST ROAD, LEFT INTO SEA(O ALBERT STREET, INTO UMGENI ROAD, IN MP FROM THE N2 TO M21, LEFT INTO INANE TO NEWLANDS WEST DRIVE, RIGHT INTO C SSWAY (NTUZUMA MAIN), RIGHT INTO MPISI ELE ROAD, RIGHT INTO NKASA ROAD, LEFT TURN ALONG INGCEBO DRIVE TO THE BUS THE ROUTES ON THE ABOVE ANNEXURE IN DM RANK 251 IN WARWICK AVENUE, RIGHT IN COCEED AS PER 2.2 OR 2.1 TO NTUZUMA. RESTRICTION IMPOSED DURING PROVISIO	COW L TO NE DA RO ASTLE ROAL INTO DEPC N REV	LAKE ROAD, INTO INANDA ROAD (M21). EW UMGENI ROAD (M19), TURN RIGHT IN DAD (M21) ALONG M21 INTO INANDA HIG EHILL DRIVE, LEFT INTO NEWLANDS D, LEFT INTO BHEJANE ROAD, LEFT INT INGCEBO DRIVE AND PROCEED TO KW DT AND RETURN ALONG INGCEBO DRIV /ERSE. ALICE STREET, LEFT INTO ALBERT STR	NTO HWAY, O VANTINI 'E TO
12.2	NTUZUI	MA A&B TO DURBAN.			
	AND RE ROAD,	DM NTINI TAXI STOP ON INGCEBO DRIVE, AL TURN, TURNING LEFT INTO MQHAWE ROAD LEFT INTO MQHAWE ROAD, RIGHT INTO MN ALANDELA ROAD, INTO INANDA ROAD (M21)), LEF ⁻ CAKA	T INTO EGUGWINI STREET, RIGHT INTO) MPALA
	AND RE ROAD, MPANG INTO CA	DM NTINI TAXI STOP ON INGCEBO DRIVE, AL STURN, TURNING LEFT INTO MQHAWE ROAD RIGHT INTO MQHAWE ROAD, LEFT INTO ING ELE ROAD, RIGHT INTO BHEJANE ROAD, RIG ASTLEHILL DRIVE, LEFT INTO HILLDALE DRIV ROAD (M21).), LEF CEBO GHT M	T INTO EGUGWINI STREET, RIGHT INTO D DRIVE LEFT INTO NKASA ROAD, LEFT /IPISI ROAD, LEFT INTO NTUZUMA MAIN) MPALA INTO , LEFT
	LEFT IN MQHAV RIGHT INTO KI	OM NTINI TAXI STOP ON INGCEBO DRIVE TO TO MQHAWE ROAD, LEFT INTO EGUGWINI S /E ROAD, LEFT INTO INGCEBO DRIVE, LEFT NTO ZAZI ROAD, INTO PHEPHENS ROAD, LE HWEZI ROAD, RIGHT INTO NKASA ROAD, RIG ELE ROAD, RIGHT INTO MALANDELA ROAD,	Stree Into Ft in Sht in	ET, RIGHT INTO MPALA ROAD, RÌGHT IN NKASA ROAD, RIGHT INTO KHWEZI ROA ITO SIGODI ROAD, LEFT INTO ZAZI ROA ITO PHINDAGEWE ROAD, LEFT INTO	TO AD,
	ALTERN	IATIVE ROUTE.			
	INTO IN RIGHT STREE OR		INTO REET	UMGEŃI ROAD (R102), INTO SOLDIERS AND PROCEED TO RANK 251 ON FIELD	WAY,
		HT INTO LEOPOLD STREET, RIGHT INTO WA CK AVENUE {WARWICK AVENUE/OLD DUTCI			1 IN

		transport Department: Transport Province of KwaZulu-Natal	GAZETTE LGKZNG19-2018- AUG REGION: ALL
12.3	CONDITI	ONS / RESTRICTIONS:	
		NGERS MAY BE PICKED UP AND/OR SET DOWN ONLY AT D NK OR TAXI STOP, WHICH SHALL EXCLUDE BUS STOPS.	DESIGNATED
		ICTION AND CONDITIONS IMPOSED BY THE TAXI APPEAL IONAL ON 04/02/2000 TO REMAIN IN FORCE.	
		DLDER IS RESTRICTED FROM PICKING UP OR SETTING DO NE AND THE SCHOOL, EITHER WAY.	WN
	PICKING	E FORWARD LEG TO DURBAN THE HOLDER IS RESTRICTEI G UP PASSENGERS FROM LEAVING MALANDELA ROAD - C MA MAIN ROAD UNTIL REACHING THE DURBAN TAXI RANK.	R
	SETTIN	E RETURN JOURNEY TO NTUZUMA THE HOLDER IS RESTR G DOWN PASSENGERS UNTIL REACHING MALANDELA ROA MA MAIN ROAD, REPECTIVELY.	
	WRITTE	OR RANKING ON PRIVATE PROPERTY IS NOT PERMITTED IN PERMISSION OF THE LANDLORD, A COPY OF WHICH MU ED TO THE BOARD.	
	ON A CO 22 OF 20 SUCH R	UT HAVING ENTERED INTO AN AGREEMENT WITH OTHER OMMON ROUTE, AS CONTEMPLATED BY SECTION 88(2)(B) 000, THE PICKING UP OR SETTING DOWN OF PASSENGER ROUTE IS NOT PERMITTED. A COPY OF SUCH AGREEMENT ED TO THE BOARD.	OF ACT S ON
	THAT CARANK, E	IKS, WHETHER ON – STREET OR OFF – STREET, ONLY THE AN BE ACCOMODATED IN THE DEMARCATED AREA MAY O EXCESS VEHICLES MUST HOLD ELSEWHERE AT DESIGNAT IG AREAS.	CCUPY THE
	RESPEC	PERMITS OR LETTERS OF AUTHORITY MUST BE PRODUCE CT OF ALL RANKS IN MUNICIPAL AREAS, IN PARTICULAR M AND CITIES AND IN PARTICULAR INTER-PROVINCIAL ATIONS.	
	TO THE GOOD TRANS CAUSE INCORE RESUL	LLOCATION OF ANY ROUTE OR PORTION OF A ROUTE IS S E CONDITION THAT IT HAS BEEN APPROVED AND ALLOCAT FAITH AND THAT SUCH ROUTE WILL BE INVALID SHOULD I PIRE THAT THE ROUTE OR PORTION THEREOF WILL, OR H D CONFLICT DUE TO IT HAVING BEEN APPROVED BASED OR RECT OR FALSE INFORMATION SUPPLIED TO THE BOARD T OF AN ERROR. IN SUCH INSTANCE THE OPERATING LICE BE RETURNED TO THE BOARD FOR CORRECTION.	FED IN T HAS ON OR AS A
		EHICLE MUST BE COVERED BY MOTOR VEHICLE INSURAN AS PERSONAL LIABILITY INSURANCE.	ICE AS

			transport Department: Transport Province of KwaZulu-Natal			GAZETTE LGKZNG19-2018- AUG REGION: ALL
1)	Ар	plication N	lumber: APP0102383	2)	Gazette Number: LG	KZNG19-2018-AUG
3)	ю	NO. 82122	PA KHUZWAYO 31054084 PATA TAXI ASSOCIATION	4)	Applicant Address: 1274 IMBALI UNIT3 PMBURG 3201	
5)		isting Lice NO. 56020	nce Holder: ZM DLAMINI 60496088	6)	Existing Licence Hol 1274 IMBALI UNIT 3 I IMBALI, PMBURG KWA ZULU NATAL 3201	
7)	Ту	pe of appli	cation: NORMAL TRANSFER	8)	Operating Licence N LGKZN0403002387	umber:
9)		hicle Type		10)	1 X 15 (SEATED) + 0	(STANDING)
- '			SUNGUNDLOVU			
12.1			LI. : FROM PATA TAXI TERMINAL/S1 (KPE0153			
		ROUTE: P RETURN I	OLITIQUE, V680, V686, RETURN V686, V68 H1, POLITIQUE, MOUNTPATRIDGE, ROUTE LE),LANGALIBALELE(LONGMARKET),RETIE	0 (TO 13, M	BRIDGE), RETURN V6 R7,MOSES MABHIDA	80, POLITIQUÈ, H1,
		ROUTE: P	ND: FROM PIETERMARITZ:BOURKE-SLATTI IETERMARITZ,PINE,MOSES MABHIDA(EDE E, V680 (TO BRIDGE)RETURN V680, V686,	INDAL	E),MR7,ROUTE13, MC	UNT PATRIDĜE,
			TIVE ROUTINGS			
		ROUTE 13	ND MARITZ,WEST STREET BUS/TAXI STATION 3, MOUNT PATRIDGE, POLITIQUE, V680 (TC E, H1, RETURN H1, POLITIQUE			
		MR7, ROL V680, POL	MARITZ,WEST STREET BUS/TAXI STATION ITE13, MOUNT PATRIDGE, POLITIQUE, V68 .ITIQUE, H1, RETURN H1, POLITIQUE	80 (TO	BRIDGE)RETURN V68	80, V686, RETURN V686,
	C.PIETERMARITZ, WESTSTREET/TAXISTATION, WEST,PRINCE ALFRED,CAMPSDRIFT,MOSES MABHIDA (EDENDALE),MR7,ROUTE 13,MOUNT PARTRIDGE,POLITIQUE,V680 (TO BRIDGE), RETURNV680, V686, RETURN V686, V680, POLITIQUE, H1 RETURN H1, POLITIQUE.					
		PASSENG	FIONS: OUTE 13, ONLY OFF-LOADING OF PASSEN SERS ALONG THIS SECTION OF THE ROUT CONDITIONS:			LOADING OF
		DISPUTES	S AGAINST PATA TAXI ASSOCIATION UZA TAXI ASSOCIATION.			

	transport Department: Transport Province of KwaZulu-Natal	GAZETTE LGKZNG19-2018- AUG REGION: ALL
12.2	FLATS .	
	ROUTE: POLITIQUE, S1, S18, S108, RE	/S1 (KPE0153) TO PIETERMARTZ: BOURKE-SLATTER (KPC0018) FURN S18, S1, POLITIQUE, MOUNT PATRIDGE, ROUTE 13, MR7, LIBALELE (LONGMARKET), RETIEF, PIETERMARITZ, SLATTER
		DURKE-SLATTER (KPC0018) TO PATA TAXI TERMINAL/S (KPE0153) MABHIDA (EDENDALE) MR7, ROUTE 13, MOUNT PARTRIDGE,
	ALTERNATIVE ROUTING	
	ROUTE13, MOUNT PARTRIDGE, POLITI	AXI STATION,WEST,BURGER,MOSES MABHIDA(EDENDALE),
		TAXI STATION, WEST, PRINCE ALFRED, CAMPSDRIFT, MOSES
		Y OFF-LOADING OF PASSENGERS IS PERMITTED. THE LOADING IN OF THE ROUTE IS NOT PERMITTED.
	DISPUTES AGAINST PATA TAXI ASSOC BY AZALEA TAXI ASSOCIATION.	CIATION
12.3	WATERCAN.	
		JS/S1 (KPE0153) TO PITERMARITZ:BOURKE-SLATTER (KPC0018) (WATERCAN) –POLITIQUE ROAD (KPE0162).
	RETURN. POLITIQUE, MOUNT PATRIDGE, ROUT (LONGMARKET),RETIEF, PIETERMARI	E 13, MR7, MOSES MABHIDA (EDENDALE),LANGALIBALELE IZ, SLATTER STREET.
	(KPE0153).	URKE-SLATTER (KPC0018) TO PATA TAXI TERMINAL/S1
	PATRIDGE, POLITIQUE.	MABHIDA (EDENDALE),MR7, ROUTE 13, MOUNT
	ALTERNATIVE ROUTING:	
	INBOUND A:POLITIQUE, S1, Y957, POLITIQUE TO	
	POLITIQUE ROAD (KPE 0162), RETURN ROUTE 13, MR7, MOSES MABHIDA(EDE	ENDALE),LANGALIBALELE
	(LONGMARKET)RETIEF,PIETERMARITZ	
	A:PIETERMARITZ,WEST STREET BUS/ MABHIDA (EDENDALE)MR7 ROUTE 13,	
	MABHIDA(EDENDALE) ROUTE13,MOUN	
	C:PIETERMARITZ,WEST STREET BUS/ CAMPSDRIFT,MOSES MABHIDA (EDEN	TAXI STATION,WEST,PRINCE ALFRED,
	PATRIDGE, POLITIQUE RESTRICTIONS:	
		G OF PASSENGERS IS PERMITTED. THE LOADING OF OF THE ROUTE IS NOT PERMITTED.
	NONE DISPUTES AGAINST PATA TAXI ASSOC	CIATION
	NONE.	

		transport	GAZETTE	
		Department: Transport	LGKZNG19-2018- AUG	
A GISTIK	SAM	Province of KwaZulu-Natal	REGION: ALL	
12.4	VUBAMAS	SI.		
	INBOUND	: FROM PATA TAXI TERMINUS/S1 (KPE0153) TO BOURKE-SLATT	ER (KPC0018).	
		POLITIQUE, S1, Y911, Y912, Y910, Y906, S1, POLITIQUE, MOUNT F IABHIDA (EDENDALE) ANGALIBALELE(LONGMARKET)RETIEF,PIF 		
	OUTBOUN (KPE0153)	ND: FROM PIETERMARITZ: BOURKE-SLATTER (KPC0018) TO PA ⁻).	TA TAXI TERMINUS/S1	
		PIETERMARITZ,PINE,MOSES MABHIDA (EDENDALE),MR7 ROUTE E,POLITIQUE.	13,MOUNT	
		TIVE ROUTING:		
INBOUND A:POLITIQUE,S1,Y957,POLITIQUE,MOUNT PATRIDGE,ROUTE 13 MR7,MOSES MABHIDA (EDENDALE),LANGALIBALELE(LONGMARKET)RETIEF,PIETERMARITZ,SLATTER IOUTBOUND:				
	A:PIETERMARITZ,WEST STREET BUS/TAXI STATION,WEST,LOOP,MOSES MABHIDA(EDENDALE),MR7ROUTE 13,MOUT PARTRIDGE,POLITIQUE B:PIETERMARITZ,WEST STREET BUS/TAXI STATION,WEST,BURGER,MOSES MABHIDA(EDENDALE),MR7,ROUTE 13,MOUNT PARTRIDGE,POLITIQUE C:PIETERMARITZ,WEST STREET BUS/TAXI STATION,WEST STATION,WEST,PRINCE			
12.5	BONGUD	CAMPDRIFT,MOSES MMABHIDA (EDENDALE),MR7,ROUTE 13 MC	JUNTPARTRIDGE, POLITIQUE.	
	INBOUND	: FROM PATA TAXI TERMINUS/S1 (KPE0153) TO PIETERMARITZ:	BOURKE-SLATTER (KPC0018)	
		IE, S1H2 TO RESERVOIR, RETURN H2, POLITIQUE, MOUNT PATE (EDENDALE)LANGALIBALELE (LONGMARKET),RETIEF,PIETERM		
	OUTBOUN	ND: FROM PIETERMARITZ:BOURKE-SLATTER(KPC0018) TO PATA	A TAXI TERMINUS/S (KPE0153)	
		ARITZ,PINE,MOSES MABHIDA (EDENDALE),MR7,ROUTE 13, MOU	JNT PATRIDGE, POLITIQUE	
	OUTBOUN	TIVE ROUTING: ND IARITZ,PINE,MOSES MABHIDA (EDENDALE),MR7,ROUTE13 MOL		
	B:PIETERI (EDENDAI C:PIETER	MARITZ,WEST STREETBUS/TAXISTATION,WEST,BURGER,MOSE LE),MR7,ROUTE13,MOUNT PARTRIDGE,POLITIQUE MARITZ,WEST STREET BUS/TAXI STATION,WEST,PRINCE ALFR RIFT,MOSES MABHIDA (EDENDALE),MR7,ROUTE 13,MOUNT PAR	ES MABHIDA IED,	
	RESTRICT	TIONS:		
	PASSENG SPECIAL (NONE	OUTE 13, ONLY OFF-LOADING OF PASSENGERS IS PERMITTED SERS ALONG THIS SECTION OF THE ROUTE IS NOT PERMITTED CONDITIONS:		
	DISPUTES NONE.	S AGAINST PATA TAXI ASSOCIATION		

			transport Department: Transport Province of KwaZulu-Natal			GAZETTE LGKZNG19-2018- AUG REGION: ALL
1)	Ар	plication N	lumber: APP0102384	2)	Gazette Number: LG	KZNG19-2018-AUG
3)	ID I	NO . 62121	/ PHUNGULA 50460082 HOPEWELL TAXI ASSOCIATION	4)	Applicant Address: PO BOX39 THORNVILLE 3760	
5)		isting Lice NO. 61010	nce Holder: TT PHUNGULA 45410081	6)	Existing Licence Hol PO BOX 39 THORNVILLE KWAZULU NATAL KWA-ZULU NATAL 3760	lder Address:
7)		pe of appli ERATING	cation: DECEASED TRANSFER AND NEW LICENCE	8)	Operating Licence N	umber: LKNKZN0122086
9)	Vel	hicle Type	: MINIBUS TAXI	10)	1 X 9-16 (SEATED) +	0 (STANDING)
11)	Re	gion: UMG	SUNGUNDLOVU			
12.1		INBOUND 1, N3) TO	opewell to Durban (OUTBOUND) FROM (Origin): Hopewell Taxi (Destination): Durban OUTBOUND (RETURN on): Hopewell Taxi Rank P117 (KPX001)			
12.2		INBOUND Chilley, Sh (Origin): M	opewell to Matatiele (FORWARD) FROM (Origin):Hopewell Taxi ra lepstone, return Shepstone, MR5, (N2) TO (De latatiele via (N2), MR5, Shepstone, return She on): Hopewell Taxi Rank P117 (KPX0001)	estinat	ion): Matatiele OUTBO	UND (RETURN)FROM
12.3						

			transport Department: Transport Province of KwaZul	u-Natal			GAZETTE LGKZNG19-2018- AUG REGION: ALL
1)	Ар	plication N	lumber: APP0102387	,	2)	Gazette Number: LG	KZNG19-2018-AUG
3)	ĪD	NO . 63041	Z MAPUMULO 55835085 SINAMUVA TAXI ASS	SOCIATION	4)	Applicant Address: G 20 NGUNI HOSTEL VOSLOORUS KWA-ZULU NATAL 1500	
5)			nce Holder: NOT API APPLICABLE	PLICABLE	6)	Existing Licence Hol NOT APPLICABLE	der Address:
7)	Ту	pe of appli	cation: NEW OPERA	TING LICENCE	8)	Operating Licence N	umber: LKNKZN0131315
9) 11)	Re		: MINIBUS TAXI ATER NORTH		10)	1 X 9-16 (SEATED) +	0 (STANDING)
12.1			ED ROUTES A TAXI ASSOCIATIOI	N			
		ADDITION	AL AUTHORITIES				
		ROUTE: 1					
		From the c the N2 Fre approved i	eway bridge and turn route of the asssociation R102 City Centre Ro	oad and Hunslett Road, right and join N2 Freew on or continue along No	ay and orth Coa	then drive along toward ast Road. Turn left at Ur	proceed along M25 pass ds Durban using an mgeni Bridge and follow the ravelling the same route
		(a) proce Street…	ed to Soldiers Way an	d turn right and join Qu	een Str	eet then drive straight u	intil turning right into Russell
			n right into Leopold Str xi Rank No.253 Warwi		d turn ı	ight into Warwick Aven	ue then turn left into the
		Return Ro From Ranl		enue turn left into Warw	ick Ave	nue then right into Alice	e Street, then either:
		(a) Drive same forw		nto Albert Street, then ri	ght into	Umgeni Road and the	n drive backwards using the
		Freeway.	At E.B.CLOETE JUNC		2 Freev	et and join Conongate F vay then turn left into M	Road then proceed on to N3 25 and left again into
12.2	2	ROUTE: 2					
		From Kwa into into R straight alo	Mashu Hostel turn left 102 Phoenix & Verula ong the road. Turn left	m turn off, proceed alor	ght into ig and f and the	Malandela Road then r curn right into Old North en right into Ardrossan F	ight again into M25 . Left Coast Road and drive Road and take an immediate

		transport Department: Transport Province of KwaZulu-Natal	GAZETTE LGKZNG19-2018- AUG REGION: ALL
12.3	ROUTE: 4		
	From Kwa Hayfields I backwards South Bou Westville N and turn le	mashu Hostel to Pinetown via New Germany: Mashu Hostel Taxi Rank turn left into Musa Road then right into Malandela Road, which leads straight into the residential area And return along the sa s then turn left into Malandela Road, and join M25 at N2 Freeway bridge tur and. Turn left at Inanda Road off ramp, proceed straight into Umgeni Road a North Direction. Proceed straight and turn left into M32 then right into Blair A eft into Shepstone Road. Turn right into M19 St John's Avenue and turn righ ie Street and then right into Hill Street and finally left into Hill Street Taxi Ra	me road (Hayfields Road) n right into N2 Freeway and turn right towards M19 Atholl Road. Continue along nt into Old Main Road, left
	Continue a	oute: etown Taxi Rank turn left into Anderson Street and left into M31 Old Main Re along and turn left into M19 pass St John's Avenue and continue along back forward route.	
12.4	ROUTE: 5	5	
	From Kwa Hayfields I backwards South Bou	Mashu Hostel Taxi Rank to Westville Prison: Mashu Hostel Taxi Rank turn left into Musa Road then right into Malandela Road, which leads straight into Mount Royal residential area. And return alc s then turn left into Malandela Road, and join M25 and at N2 Freeway bridg and. At E.B.CLOETE Junction proceed right and join N3 Freeway Westbour bine Road off ramp, proceed along Spine Road and join Spine Road Extens Prison.	ong Hayfields Road e turn right into N2 Freeway id towards Westville. Turn
	Return Ro From Wes Westville F	stville Prison drive backwards using the same forward route as reflected abo	ove in the forward route to
12.5	ROUTE: 6		
	From Kwa KwaMashi	Mashu Hostel Taxi Rank to Sibaya Casino & and Return: Mashu Hostel Taxi Rank turn left into Musa Road then right into Malandela u Highway. At N2 Freeway bridge turn left into N2 Freeway Northbound. An turn left into Sibaya Drive and turn right into Sibaya Casino Taxi Rank and r	d proceed along N2

		Cransport Department: Transport Province of KwaZulu-Natal		GAZETTE LGKZNG19-2018- AUG REGION: ALL
1)	Application Nu	mber: APP0102397	2)	Gazette Number: LGKZNG19-2018-AUG
3)	Applicant: TM ID NO. 5905115 Association: A		4)	Applicant Address: P O BOX 161 WINKLESPRUIT KWAZULU NATAL
5)	Existing Licent ID NO. NOT AP	ce Holder: NOT APPLICABLE PLICABLE	6)	4145 Existing Licence Holder Address: NOT APPLICABLE
7)	Type of applica	ation: NEW OPERATING LICENCE	8)	Operating Licence Number: LKNKZN0117237
9)	Vehicle Type:	MINIBUS TAXI	10)	1 X 9-16 (SEATED) + 0 (STANDING)
11)	Region: GREA	TER NORTH		

		transport Department: Transport Province of KwaZulu-Nat	al	GAZETTE LGKZNG19-2018- AUG			
12.1		I TO DURBAN		REGION: ALL			
12.1	Starting fro Langalibal Road – (in	om any of the Inner Circle p ele School, left into MR93, i to Soldier's Way, right into (right into Leopold Street, rig	oints/ranks (internal) on Road D403, (M nto KwaMashu Highway (M25), into No Queen Street, right into Field Street and ght into Warwick Avenue, into Centenar	rth Coast Road (R102), into Umgeni I proceed to Soldier's Way Taxi			
	1.2. ALTE	RNATIVE ROUTE					
	to the N3,	along the N3, into Old Dutc	ı Highway (M25), turn right into the on-r h Road, - (left into Centenary Road and Soldier's Way, right into Soldier's Way T	proceed to Centenary Road Taxi			
	1.3. ALTE	RNATIVE ROUTE					
	left into the the off-ram	e off-ramp to Inanda Road (ip to Inanda Road (M21), al	u Highway (M25), turn right into the on-r M21), into Sea Cow Lake Road, right in ong the off-ramp, left into Umgeni Roac s Way or Centenary Road Taxi Rank us	to North Coast Road, or, turn left into I (M19), along M19) – into Umgeni			
	D403, or, f	ollow the road which goes p	n Westham Drive, along the Road leadin bass Ohlange High School on the South g any of the routes detailed above.				
	RETURN 1.5. DURE	ROUTE: SAN TO AMAOTI					
	KwaMash	u Highway (M25), along M2	eld Street, into Albert Street, into Umger 5, into Main Road 93, along MR93, turn any of the Inner Circle Points or Informa	right into D403, along D403 passing			
	RESTRIC	TED FROM PICKING UP A TTING DOWN ON THE RE	T KWA LANGALIBALELE SCHOOL ON TURN JOURNEY.	I THE FORWARD JOURNEY AND			
	1.6. ALTE	RNATIVE RETURN ROUTE	E				
	Road, into	the N3 Western Freeway, a	eld Street, left into Leopold Street, along along the N3, left into the on-ramp to the MR25), into MR93, and continue as per	e N2, into N2, along the N2, left into			
	1.7. RETU	RN ROUTE					
	From Centenary Road Taxi Rank, right into Market Road, left into Alice Street, left into Albert Street, into Umgeni Road, into North Coast Road, into KwaMashu Highway (M25), into MR93 and continue as per the Return Route or Alternative Return Route 1 A.						
	1.8.ALTERNATIVE RETURN ROUTE						
	along the l	N3, left into the on-ramp to t	t into Market Road, right into Leopold Si he N2, into the N2, along the N2, left in 93 and continue as per Return Route 1	to the off-ramp to KwaMashu			
12.2	ROUTE 3						
	АМАОТІ Т	O MOUNT EDGECOMBE					
	D403, pas ramp to th	sing Langalibalele School, t	oints / Informal Ranks (Amaoti) on Road urn left into Main Road 93, into KwaMa left into M41 off-ramp, left into Metropo urn.	shu Highway (M25), left into the on-			

		transport Department: Transport Province of KwaZulu-Natal	GAZETTE LGKZNG19-2018- AUG REGION: ALL
12.3	ROUTE 4		
	1. AMAOT	I TO CROSS ROADS (KWAMASHU)	
	into KwaM	oti (Inner Circle Points), along D403 pass Langalibalele School, left into Ma lashu Highway (M25), turn left into the off-ramp to Malandela Road / MR93 (along the same route.	
	RETURNI	ROUTE 4	
	4.2. KWAN	ASHU CROSS ROADS TO AMAOTI	
	on-ramp to	Mashu Cross Roads Taxi Rank (corner of Malandela Road / MR93), into Ma o KwaMashu Highway (M25), into Main Road 93, along Main Road 93, turn i angalibalele School and proceed to any of the Inner Circle Points / Informal I	right into D403, along D403,
12.4	ROUTE 6		
	АМАОТІ Т	O VERULAM	
	Langalibal Provincial	oti (Inner Circle Points) (Zwelisha Informal Rank) Mfeka's Kraal, on Road D ele School, left into Main Road 92, along MR93 into KwaMashu Highway, le Road (R102), along R102, right into Wicks Street, turn left into Todd Street, an approved Taxi Rank on Ireland Street and return.	ft into the on-tamp to the
12.5	ROUTE 7 AMAOTI T	O UMHLANGA ROCKS	
	left joining Phoenix H Drive (M12	om any of the Inner Circle Points / Informal Ranks on Road D403 (Mfeka's K Westham Drive, left into Lenham Drive, right into Northern Drive, left into Pl ighway, turning right into the on-ramp to M41, along M41, left into the off-rai 2), left into Umhlanga Rocks Drive, along M12, turn right into Lighthouse Ro ed to an approved taxi rank on Tanager Way.	hoenix Highway, along mp to Umhlanga Rocks
	LENHAM I	TION: {NO PICKING UP OF PASSENGER ON THE FORWARD JOURNE) DRIVE UNTIL REACHING THE TAXI RANK ON TANAGER WAY AND NO JOURNEY UNTIL REACHING LENHAM DRIVE}	

		transport Department: Transport Province of KwaZulu-Natal		GAZETTE LGKZNG19-2018- AUG REGION: ALL
1)	Application I	Number: APP0102401	2)	Gazette Number: LGKZNG19-2018-AUG
3)	Applicant: M ID NO. 56032 Association:		4)	Applicant Address: P O BOX 152 WARTBURG KWAZULU NATAL 3233
5)	Existing Lice ID NO. NOT	ence Holder: NOT APPLICABLE APPLICABLE	6)	Existing Licence Holder Address: NOT APPLICABLE
7)	Type of appl	ication: NEW OPERATING LICENCE	8)	Operating Licence Number: LGKZN0403000936
9)	Vehicle Type	: MINIBUS	10)	1 X 15 (SEATED) + 0 (STANDING)
11)	Region: UMC	GUNGUNDLOVU		
12.1	(DESTINA UNNAME LANGALIE OUTBOUI SYNDICA	NTION): QUEEN STREET TAXI TERMINAL (D ROAD, D239, P9, MR6, BHAMBAHTA (GF BALELE, (LONGMARKET), MSUKWANA (ΕΛ ND FROM (ORIGIN): QUEEN STREET TAX	(KPX003 REYTOV AST), C. I TERMI CHURCH	VN), D73 CHURCH, OLD MARKET, ALCUTA.

		transport Department: Transport Province of KwaZulu-Natal			GAZETTE LGKZNG19-2018- AUG REGION: ALL
1)	Application	Number: APP0102415	2)	Gazette Number: LG	KZNG19-2018-AUG
3)	ID NO. IT000	MONDLI FREEMAN NDHLELA TRUST 601/2016 : POMEROY TAXI ASSOCIATION	4)	Applicant Address: P.O BOX 2443 POMEROY 3020	
5)	Existing Lic ID NO. 8001	ence Holder: MF NDHLELA 105391080	6)	Existing Licence Hol MZWENI AREA POMEROY KWAZULU NATAL	der Address:
				3020	
7)	Type of app	lication: DECEASED TRANSFER	8)	Operating Licence N	umber: LKNKZN0118705
9)	Vehicle Type	e: NOT AVAILABLE	10)	1 X 13 (SEATED) + 0	(STANDING)
11) 12.1	Region: UM	ZINYATHI			
	POMERC From Ponto Wilson Karl Land Hattingsp N11 follow Vrede, fol Heidelbur From Sim Anderson Commiss from DeV Station Ta POMERC From Ponto Wilson Karl Land Hattingsp follow N1 Laingsnel Dan Piena Lombaarc R23 Pas	DY TAXI ASSOCIATION DY TO JOHANNESBURG: ALTERNATIVE 1 neroy Taxi Rank (Shepstone Street) turn right is Street, Dundee, From Wilson St turn left into V man Street (R68), From Karl Landman Street ruit, from Hattingspruit follow R621 to Dannhau v N11 to Newcastle, from Newcastle turn left o low R34 to Comelia (R103), follow R103 to Vill g, follow N3 to Johannesburg, from N3 turn left ert Road (M31) follow into End Street, From El Street to Nugget Street, From Nugget Street t ioner Street turn left into Rissik Street (M9), F illers Street turn left into Wanderers, from Wan axi Rank return. DY TO JOHANNESBURG: ALTERNATIVE 2 neroy Taxi Rank (Shepstone Street) turn right in Street, Dundee, from Wilson Street turn left int man Street (R68), from Karl Landman Street for ruit, from Hattingspruit follow R621 to Dannhau to Newcastle Bypass, From Newcastle Bypass < Street turn left into Joubert Street, From Joub ar Street turn left into R23 follow R23 to Sta d Street, from Lombaard Street turn left into Kre Greylingstad, follow R23 Pass Balfour, follow F iburg , follow N3 to Johannesburg, from N3 turn on Siemert Road (M31) follow into End Street,	/ictoria follow user, F nto R3 lers, Fi t onto nd Stre urn lef from R derers into R3 to Victo blow F user, fr is follow pert Str andertc og Stre 23to F n left o	Street (R68), From Vic R68, from R68 turn righ rom Dannhauser follow 4 (Memel), follow R34 to om Villers turn right on M2, from M2 off- ramp of eet off – ramp onto Ande t into Commissioner Stre tissik Street (M9) turn rig turn left into Noord Stre 33 Pomeroy, follow R33 oria Street (R68), from V 868, from R68 turn right om Dannhauser follow I w N11 to Volksrus (Lain eet turn right into Dan F on (Botha Street), from E et, from Krog Street exi leildelburg, At Heildelbu nto M2, from M2 off ram	toria Street turn right into it into R621, follow R621 to R621 to N11 turn right onto o Memel, follow R34 to to N3, follow N3 to onto Siemert Road (M31), erson Street, From eet (R24), from ght into DeVillers Street, eet Johannesburg Railway to Helpmekaar, follow R33 /ictoria Street turn right into into R621 follow R621 to R621 to N11, turn right N11, gsnek Street), From Pienaar Street (R543), From 80tha Street turn left into t Standerton on R23 follow urg turn right onto N3 ap onto Siemert Road
12.2	Commiss Street, fro Railway S ROUTE 2 POMERC	PY TO TUGELA FERRY: neroy Taxi (Shepstone Street) turn left onto R3	M9), fr om Wa	om Rissik Street (M9) tu Inderers turn left into No	urn right into De Villers bord Street - Johannesburg

	transport Department: Transport Province of KwaZulu-Natal	GAZETTE LGKZNG19-2018- AUG REGION: ALL
12.3	ROUTE 3	
	POMEROY TO DUNDEE	
	From Pomeroy Taxi Rank (Shepstone Street) turn left onto R33 follow R33 to Helpm Street, Dundee, from Wilson Street (R68) turn right into Victoria Street (R68), from V into taxi rank off local and load and return.	
12.4	ROUTE 0	
	From Pomeroy Taxi Association to point within province of KZN only. No picking up on routes.	or setting down of passengers

			transport Department: Transport Province of KwaZulu-Natal			GAZETTE LGKZNG19-2018- AUG REGION: ALL
1)	۸n	nlication N	Number: APP0102417	2)	Gazette Number: LG	
	-	-		,		KZNG19-2016-AUG
3)	ID	NO. 63041	Z MAPUMULO 55835085 SINAMUVA TAXI ASSOCIATION	4)	Applicant Address: B388 UMQHELE ROA KWAMASHU 4360	AD
5)			nce Holder: NOT APPLICABLE APPLICABLE	6)	Existing Licence Hol NOT APPLICABLE	der Address:
7)	Ту	pe of appli	cation: NEW OPERATING LICENCE	8)	Operating Licence N	umber: LKNKZN0111069
9)	Ve	hicle Type	: MINIBUS TAXI	10)	1 X 9-16 (SEATED) +	0 (STANDING)
11)			ATER NORTH			· · · · ·
12.1						
			ED ROUTES A TAXI ASSOCIATION			
		ADDITION	IAL AUTHORITIES			
		ROUTE: 1				
		From KwaMashu Crossroads to Durban: From the corner of Malandela Road and Hunslett Road, Eastbound M25 on ramp then proceed along M25 pass the N2 Freeway bridge and turn right and join N2 Freeway and then drive along towards Durban using an approved route of the association or continue along North Coast Road. Turn left at Umgeni Bridge and follow the direction to R102 City Centre Route and join Umgeni Road. Pass Durban Station still travelling the same route and then either:				
		(a) proceed to Soldiers Way and turn right and join Queen Street then drive straight until turning right into Russell Street				
		(b) or turn right into Leopold Street drive straight up and turn right into Warwick Avenue then turn left into the minibus taxi Rank No.253 Warwick Avenue.				
		Return Route: From Rank No.253 Warwick Avenue turn left into Warwick Avenue then right into Alice Street, then either:				
		(a) Drive straight and turn left into Albert Street, then right into Umgeni Road and then drive backwards using the same forward route.				
		(b) Or turn right into Market Road then right into Leopold Street and join Conongate Road then proceed on to N3 Freeway. At E.B.CLOETE JUNCTION proceed along N2 Freeway then turn left into M25 and left again into Malandela Road then drive backwards to the starting point.				
12.2		ROUTE: 2				
		From KwaMashu Hostel Taxi Rank to Redhill Railway Station via Briardene Area: From KwaMashu Hostel turn left into Musa Road and right into Malandela Road then right again into M25 . Left into into R102 Phoenix & Verulam turn off, proceed along and turn right into Old North Coast Road and drive straight along the road. Turn left into North Coast Road and then right into Ardrossan Road and take an immediate left into Redhill Railway Station and return along the forward route in reverse				

		transport Department: Transport Province of KwaZulu-Natal			GAZETTE LGKZNG19-2018- AUG REGION: ALL
1)	Application	Number: APP0102423	2)	Gazette Number: LG	KZNG19-2018-AUG
3)	Applicant: N ID NO. 74082 Association		4)	Applicant Address: EKUKHANYA NO. 1 ISIPINGO KWA ZULU NATAL	
				4033	
5)	Existing Lic ID NO. NOT	ence Holder: NOT APPLICABLE APPLICABLE	6)	Existing Licence Hol NOT APPLICABLE	der Address:
7)	Type of app	lication: NEW OPERATING LICENCE	8)	Operating Licence N	umber: LKNKZN0116416
9)	Vehicle Type	e: MINIBUS	10)	1 X 15 (SEATED) + 15	5 (STANDING)
11)	Region: NIN	GIZMU 2			
12.1	1.0 From Kwa Mnyandu station proceed along unnamed road proceed along, left into road towards Q section pass 1722 on the left. Turn left to Mango Close. Pass Solo West to the right. Pass Fern Crescent on the left .Pass Banana Road on the right, Pass Masithole Close on the right .Pass 2nd Banana Road on the right where it joins uMdlebe Road again. Turn right where uMdlebe joins with Banana Road. Drive back on uMdlebe Road to the station (Kwa Mnyandu). Turn right to Mango Close. Turn right into Road 1703. Pass the station loading all stops. Pass Road 1720 on the left .Pass Road 1729 on the right .Pass Road 1731 on the right .Pass Road 1717 on the left .Pass Road 1741 on the right .(office stop) Pass Road 1745 on the right .Pass Road 1710 on the left Pass road 1715 on the left .Pass Road 1743 on the right (Gasa Stop) loading .Pass Road 1706 on the left. Turn left into Road 1720. Pass Road 1702. Pass Road 1708 on the left. Pass Road 1704 on the left. Right into Mangosuthu Highway towards Durban. Pass Mangosuthu Technikon On the right. Pass 1st and 2nd robots and loading zone at left. After third robots at Kwa Mdladla turn right into Prince Mcwayizeni Drive to Isipingo next to uMlazi Court. Pass SAPS on the left, pass Engen garage on the left. Take last loading Point at Malandeni turn -off after passing Jeena Shopping Centre on the right, turn right to Old Main Road. Pass Pilgrim railway station (may offload). Pass Robots across Prospecton Road. Pass Metro Police on the right. Turn right into Alexander Avenue next to Pick 'n Win and offload. Turn right to Thomas Avenue before Redbro Center, Turn left after Redbro Center. Enter the rank next to electricity pole GPK CO4.				
12.2	RETURN	RETURN ROUTES:			
	Metro Pol Mcwayize across rol Technical Turn left t left gates Pass Gas left to Mar	2.0 Left into Thomas Avenue towards Inwadi Road. Turn right on Inwadi Road. Turn left into Old Main Road. Pass Metro Police on the left. Cross the robots straight leaving Prospecton Road on the right. Turn left into Prince Mcwayizeni Drive at the end of Old Main Road opposite Glebe stadium. Pass Jeena's shopping center on the left across robots. Start offloading at Malandeni turn off pass Engen garage proceding towards SAPS pass uMlazi Technical on the left. Pass uMlazi court on the right offloading at all these points. Left to. Mangosuthu Highway. Turn left to Com. Tech on the left. Pass Mangosuthu Technikon on the left and turn left into Road 1702, Pass tow left gates on the Mangosuthu Technikon and turn right to the Road 1703. Pass Gasa rank office and Londolo. Stops, offloading. Offload at kwa Mnyandu station. Proceed on Road and turn left to Mango Close. Turn left to uMdlebe (offloading) till it joins Banana Road After offloading come back to rank at Kwa Mnyandu Station.			

		transport Department: Transport Province of KwaZulu-Natal			GAZETTE LGKZNG19-2018- AUG REGION: ALL
1)	Applicatio	n Number: APP0102429	2)	Gazette Number: LG	KZNG19-2018-AUG
	ID NO. 640	RN KHULUSE 5235472086 n: UMNGENI TAXI ASSOCIATION	4)	Applicant Address: 273 UMNGENI ROAD DURBAN KWA-ZULU NATAL	
				4001	
		i cence Holder : NOT APPLICABLE T APPLICABLE	6)	Existing Licence Hole NOT APPLICABLE	der Address:
7)	Type of ap	plication: NEW OPERATING LICENCE	8)	Operating Licence N	umber: NOTAVAILABLE
9)	Vehicle Ty	pe: MINIBUS	10)	1 X 15 (SEATED) + 0	(STANDING)
11)	Region: D	JRBAN CENTRAL			
12.1	RETUR	N JOURNEY:			
	RIGHT WARW	KOZI PLACE, LEFT INTO INTERSITE AVENU INTO QUEEN STREET, RIGHT INTO RUSSE ICK AVENUE, RIGHT INTO ALICE STREET, F ANK ON MARKET ROAD.	L STREE	ET, LEFT INTO LEOPO	LD STREET, RIGHT INTO
12.2	FOWAF	RD JOURNEY:			
	STREE	T ROAD, RIGHT INTO LEOPOLD STREET, F T, LEFT INTO ALBERT STREET, INTO UMGE DRTH COAST ROAD AND RETURN.	RIGHT IN ENI ROA	ITO WARWICK AVENU D, INTO NORTH COAS	E, RIGHT INTO ALICE IT ROAD, RIGHT INTO
12.3	FORWA	ARD JOURNEY: START-MARKET ROAD			
		INTO LEOPOLD STREET, RIGHT INTO WAR T STREET, INTO UMNGENI ROAD, RIGHT IN N.			
12.4	RETUR	N JOURNEY:			
	WAY, F INTO W	ORTH COAST ROAD, LEFT INTO NORTH CO NGHT INTO QUEEN STREET, RIGHT INTO R VARWICK AVENUE RIGHT INTO ALICE STRE XI RANK ON MARKET ROAD.	RUSSEL :	STREET, LEFT INTO LI	EOPOLD STREET, RIGHT

		transport		GAZETTE
9		Department: Transport		LGKZNG19-2018- AUG
	AUSSILIUME SAUH	Province of KwaZulu-Natal		REGION: ALL
1)	Application	Number: APP0102431	2)	Gazette Number: LGKZNG19-2018-AUG
	Applicant: S ID NO. 77072 Association: ASSOC.		4)	Applicant Address: P.O BOX 436 NQUTHU 3135
	Existing Licence Holder: SS GASA ID NO. 4202055169088			Existing Licence Holder Address: P O BOX 1189 NQUTHU KWAZULU-NATAL 3135
7) .	Type of appl	ication: NORMAL TRANSFER	8)	Operating Licence Number: LGKZN0203000595
	Vehicle Type		10)	1 X 14 (SEATED) + 0 (STANDING)
	Region: UMZ			
12.1	NZIMAND	RACE SUB RANK, INTO AND ALONG P54, IN DE MINE AND RETURN.		
12.2	NZIMAND	FROM GRACE SUB RANK, INTO AND ALONG P54, INTO R34, RIGHT INTO P251 AND PROCEED TO NZIMANDE MINE AND RETURN.		
12.3	NQUTHU	TO DUNDEE		
	FROM NQUTHU TAXI RANK, INTO P36/2 INTO R68, LEFT INTO R33 INTO VICTORIA STREET, RIGHT INTO SMITH STREET INTO DUNDEE TAXI RANK AND RETURN TO NQUTHU ALONG THE FORWARD ROUTE IN REVERSE.			
12.4	FROM NQUTHU TAXI RANK INTO AND ALONG R68 AND AND TURN RIGHT INTO P16/3 TO P32 KWABALOYI QHUDENI AND RETURN TO NQUTHU WITH ALONG THE FOWARD ROUTE IN REVERSE.			
12.5	FROM SI	BONGILE ALONG L1993 INTO R68 AND PRC	DCEED) INTO NQUTHU TAXI RANK AND RETURN.
12.6		FROM MABULULWANE SUB TAXI RANK INTO AND ALONG D1297 INTO R68 AND PROCEED TO NQUTHU TAXI RANK AND RETURN.		
12.7		FROM KWAMBATHA TRADING STORE INTO AND ALONG D1347, RIGHT INTO P54 AND PROCEED TO NQUTHU TAXI RANK AND RETURN ALONG THE FORWARD ROUTE IN REVERSE.		
12.8		FROM AUGUSTINE'S SCHOOL INTO AND ALONG D1361,RIGHT INTO R68 AND PROCEED TO NQUTHU TAXI RANK AND RETURN ALONG THE FORWARD ROUTE IN RESERVE.		
12.9		FROM SILUTSHANA SUB RANK INTO AND ALONG R68 TO NQUTHU TAXI RANK AND RETURN ALONG THE FORWARD ROUTE IN RESERVE		
12.10		FROM HLATHI DAM SUB RANK INTO AND ALONG R68 TO NQUTHU TAXI RANK AND RETURN ALONG THE FORWARD ROUTE IN RESERVE.		
12.11	NQUTHU	FROM ISANDLWANA SUB RANK INTO AND ALONG P58,TURN LEFT INTO R68 AND PROCEED TO NQUTHU TAXI RANK AND RETURN ALONG THE FORWARD ROUTE IN REVERSE.		
12.12	TAXI RAN	IK AND RETURN ALONG THE FORWARD RO	OUTE	
12.13	FROM MABULULWANE SUB TAXI RANK INTO AND ALONG D1297 INTO R68 AND PROCEED TO NQUTHU TAXI RANK AND RETURN.			
12.14	RANK AN	FROM HLAZAKAZI SUB TAXI RANK INTO AND ALONG D1362, INTO R68 AND PROCEED TO NQUTHU TAXI RANK AND RETURN.		
12.15		FROM MBOKODWE TO NQUTHU INTO AND ALONG L1992, INTO R68 PROCEED TO NQUTHU TAXI RANK AND RETURN.		
12.16	FROM GF	RACE SUB RANK INTO AND ALONG P53 TO	NQU	HU TAXI RANK AND RETURN.
12.17	FROM GF	FROM GRACE SUB RANK TO MONDLO ALONG P411 AND RETURN.		
12.18	FROM GRACE SUB RANK TO KINGSLEY, INTO AND ALONG P54 TO BLOODRIVER, LEFT INTO P34-2, P33, LEFT INTO KINGSLEY, INTO AN APPROVED TAXI RANK AND RETURN.		NK AND RETURN.	
12.19		RACE SUB TAXI RANK, INTO AND ALONG P O UTRECHT TAXI RANK AND RETURN.	54, IN	TO R34 (P41), AND PROCEED TO UTRECHT,

MUNICIPAL NOTICES • MUNISIPALE KENNISGEWINGS

MUNICIPAL NOTICE 100 OF 2018

ETHEKWINI MUNICIPALITY: FILM BY-LAW, 2018

NOTICE IS HEREBY GIVEN that the eThekwini Municipal Council has enacted, by way of resolution in terms of section 12 of the Local Government: Municipal Systems Act, 32 of 2000, the Film By-law, 2018 contained hereunder.

Mr S. C. Nzuza City Manager

City Hall Dr Pixley Ka-Isaka Seme Street Durban

Dated: 2018-08-30

ETHEKWINI MUNICIPALITY: FILM BY-LAW, 2018



Adopted by Council on the: 2018-06-28

FILM BY- LAW, 2018

To facilitate and regulate filming within the eThekwini municipal area, to provide for the issuing of a film permit; to provide for filming in environmental sensitive areas; to provide for the use of municipal services during filming; to provide for the duties of film permit holder, location manager or nominated official; to provide for prohibitions, offences and penalties and to provide for matters incidental thereto.

PREAMBLE

WHEREAS the Municipality has executive authority in respect of, and has the right to administer the local government matters listed in Parts B of Schedule 4 and 5 relating to local tourism, local amenities, public places and control of public nuisances;

WHEREAS the Municipality recognises the role that filming plays in the economy of eThekwini;

WHEREAS the Municipality adopts a developmental approach to filming within a wellmanaged municipal area, consideration must also be given to–

- (a) the promotion of social and economic development;
- (b) the promotion of a safe and healthy environment;
- (c) municipal planning;
- (d) learning and development of human capital; and
- (e) the management of public places and public roads;

WHEREAS the Municipality recognises the need to promote the establishment of eThekwini Municipality as a dynamic, creative, innovative cost-effective production centre for all forms of entertainment media products, where the film and media sector contributes significantly to the economy and to the international profile of eThekwini Municipality and all its citizens;

WHEREAS the Municipality is committed to facilitating the processing of applications for permission to carry out filming in its area of jurisdiction, and to ensure that such facilitation occurs through the Durban Film Office, a division of the Economic Development Investment Promotion Unit within the eThekwini Municipality's Sustainable Development and City Enterprise Cluster;

WHEREAS the Municipality recognises the need to build co-operation and partnerships between key local and international players and establish linkages and synergies with provincial and national programmes;

AND WHEREAS the Municipality intends to continue providing a facility, through the Durban Film Office, for the processing of applications for filming, whilecontinuing to act within the constraints of the Constitution and existing legislation;

NOW THEREFORE the Municipal Council of eThekwini Metropolitan Municipality, acting in terms of section 156 read with Schedules 4 Part B and 5 Part B of the Constitution of the Republic of South Africa, and read with section 11 of the Local Government: Municipal Systems Act, 2000 (Act No. 32 of 2000), hereby makes the following By-law:

TABLE OF CONTENTS

- 1. Definitions
- 2. Interpretation of the By-law
- 3. Application of By-law
- 4. Control of filming
- 5. Application for filming
- 6. Filming on roads
- 7. Children on set
- 8. Procedure for use of animals on set
- 9. Special effects
- 10. Filming in environmentalsensitive areas
- 11. Use of municipal services
- 12. Use of municipal property
- 13. Duty of permit holder, location manager or nominated authority
- 14. Insurance
- 15. Prohibitions
- 16. Compliance notice
- 17. Recovery of costs
- 18. Right of entry and inspection
- 19. Offences

- 20. Penalties
- 21. Delegations
- 22. Appeals
- 23. Short title and commencement

Schedule A: time frames

Definitions

1.In this By-law, unless the context indicates otherwise-

"**authorised official**" means a person authorised to implement the provisions of this By-law, including but not limited to—

(a) peace officers as contemplated in section 334 of the Criminal Procedure Act, 1977 (Act No. 51 of 1977);

(b) municipal or metropolitan police officer as contemplated in the South African Police Service Act, 1995 (Act No. 68 of 1995); and

(c) such employees, agents, delegated nominees, representatives and service providers of the municipality as are specifically authorised by the municipality in this regard: Provided that for the purposes of search and seizure, where such person is not a peace officer, such person must be accompanied by a peace officer;

"child" means any person under the age of 18 years and "children" has a corresponding meaning;

"child performer" means a child under the age of 18 years employed or contracted as an actor or performer in a motion picture or live theatrical production, or in a radio or television production or similar production for commercial media;

"coastal area" means the land that constitutes the coastal zone of a coastal municipality;

"Constitution" means the Constitution of the Republic of South Africa, 1996;

"**DMOSS**" means Durban Metropolitan Open Space System, a system of open spaces incorporating areas of high biodiversity value (private and public owned) composed of a variety of habitat types linked together in an ecologically viable network;

"**Durban Film Office**" means the office within eThekwini Municipality falling part of the Economic Development Cluster and responsible for matters regarding films and filmmaking including the granting of filming permitsand "**Film Office**" has a corresponding meaning;

"environmental impact assessment" means a systematic process of identifying, assessing and reporting environmental impacts associated with a proposed development activity;

"environmental management programme" means a practical programme that provides a description of the methods and procedures for mitigating and monitoring impacts, as well as containing environmental objectives and targets needed to reduce or eliminate negative environmental impacts;

"environmental sensitive areas" means land and water areas containing natural features or ecological functions, and structures, building and landscapes of such significance as to warrant their protection in the best long-term interest of the people and environment of eThekwini Municipality, and includes: -

- (a) Open space areas within DMOSS, identified as having significant biodiversity value;
- (b) Wetlands;
- (c) Rivers and Riparian Areas;
- (d) Floodplains;
- (e) Estuaries;
- (f) Coastal Dune System, Rocky Shores and Intertidal Zones;
- (g) Municipal Conversation Areas; and
- (h)Sites of historical and cultural significance and value to eThekwini Municipality;

"filming" means the recording of moving or still images, whether on film or video tape, digitally or by any other means, and all film-related activities attendant thereto but excludes –

(a) the video recording of a wedding ceremony or other private celebrations or event for the purposes of making a video record thereof for its participants;

(b) street interviews, press conferences or the recording of current affairs or news for immediate release including reporters, photographers or cameramen in the employ of a newspaper, news service, or similar entity engaged in on-thespot print media, publishing or broadcasting, of news events concerning those persons, scenes or occurrences which are in the news and of general public interest;

(c) family videos;

(d) studio filming; and

(e) filming activities, whether motion or still photography, conducted on

private property, facilities or buildings, including open spaces where dedicated parking or government services are not required,

and "film production assignment" has the corresponding meaning;

"film-related activities" means all activities attendant to filming, including but not limited to-

(a) interruption of traffic on public roads, public parking or pedestrians on sidewalks for the purpose of carrying out a film production assignment;

(b) the running of wires or cables across or over sidewalks or public roads for the purpose of carrying out a film production assignment;

(c) activities that are conducted on beaches, beach or launch sites, coastal areas, public launch sites, vehicle launch sites or stadiums for the purpose of carrying out a film production assignment;

(d) the use of generators, tripods or camera dollies on sidewalks, public roads or public parking for the purpose of carrying out a film production assignment;

(e) activities that have an impact on public parking and public open spaces and environmentally protected areas for the purpose of carrying out a film production assignment;

(f) filming activities that will generate noise and air pollution;

(g) use of animals on set for the purpose of carrying out a film production assignment;

(h) filming activities that will impact on a municipal property; and

(i) any other activity that may be determined by the Municipality as being undertaken for the purpose of carrying out a film production assignment; "film permit" means a permit issued in terms of section 5 of this By-law;

"**location code of conduct**" means a set of regulatory guidelines that are considered binding and applicable on any person who is a member of the film production assignmenttaking place in a specified location within the eThekwini Municipality;

"location manager" means a member of the film crew responsible for-

- (a) finding and securing locations to be used;
- (b) obtaining all needed fire, police and other governmental permits; and
- (c) coordinating the logistics involved for the production to successfully
- complete its necessary work,

and is also the face of the production to the community and responsible for addressing the issues that may arise due to the production's impact on the community;

"municipal council" or "council" means the eThekwini municipal council, a municipal council referred to in section 157(1) of the Constitution;

"**municipal property**" means property owned by, leased by or under the control of the Municipality;

"**Municipality**" means eThekwini Municipality, a category A municipality as envisaged in terms of section 155(1) of the Constitution of the Republic of South Africa;

"notification letter" means a letter issued by the permit holder or production company to residents or businesses in an area where filming is going to take place informing them about the intended film production assignmentand "concurrence letter" has a corresponding meaning;

"**permit holder**" means a person who has been issued with a film permit in terms of this By-law;

"person" means a natural or juristic person, and includes an organ of state;

"production company" means a company that provides a physical basis for works in the various categories such as film, television, radio, performing arts and new media art; "**public place**" means any square, park, recreation ground, sportsground, sanitary lane or open space which has-

(a) in connection with any subdivision or layout of land into erven,

been provided, reserved or set apart for the use by the public, or the owners or occupiers of such erven, whether or not it is shown on a general plan, plan of subdivision or diagram;

(b) at any time been dedicated to the public;

(c) been used by the public without interruption for a period of at least 30 years; or

(d) at any time been declared or rendered as such by the Municipality or other competent authority;

"**special effects**" means an illusion created for films and television by props, camerawork or computer graphics;

"stunt" means an unusual and difficult physical feat or an act requiring a special skill performed for artistic purposes usually on television, theatre, cinema or film; and

"unusual requests" means permit application requesting permission to conduct out of the ordinary filming activities that will require extended consultation with government departments, communities and regulatory guidelines.

Interpretation of the By-law

2. If there is a conflict of interpretation between the English version of this By-law and a translated version, the English version prevails.

Application of By-law

3.(1) This By-law applies to all filming which occurs within the jurisdiction of the eThekwini Municipality.

(2) If filming or film-related activities by a production company takes place in an area that forms part of Ingonyama Trust Board, the production company must notify the Chief of the area and seek his or her approval.

(3) The approval contemplated in terms of sub-section (2), must be communicated to the Durban Film Office three days before such filming takes place.

Control of filming

4. (1) No person may carry out or undertake any filming on municipal property or in a public place–

(a) without a valid film permit issued by the Durban Film Office on behalf of the Municipality;

- (b) otherwise than in accordance with any applicable legislation; and
- (c) unless he or she acts in accordance with any terms and conditions, as may be determined by the Municipality subject to subsection (2).

(2) The provisions of subsection (1) also apply tofilm-related activityon municipal property or in a public place where the actual recording of the film takes place on land other than municipal property or a public place.

(3) The Municipality may exercise its rights to access or intervene ina film production assignment if there is an emergency.

Application for filming

5.(1) Any person who intends to conduct filming within the eThekwini Municipality must submit an application to the Durban Film Office.

(2) The application for a film shoot must include, but is not limited to, the submission of the following documents:

- (a) film permit application form;
- (b) public liability insurance;
- (c) signed copy of the location code of conduct;
- (d) indemnity form;
- (e) notification letter
- (f) proof of payment of a fee referred hereto in subsection (3) if applicable; and

(g) any other document or information that may be requested by the Durban Film Office depending on the nature of the shoot. (3) The Durban Film Officemay request any person who intends to carry out or conduct filmingon municipal property or in a public place, to pay a fee in order to carry out such filming within eThekwini Municipality.

(4) An application to conduct a film production assignmentreferred hereto in subsection (1) by any person, must be submitted to the authorised official in accordance with the timeframes detailed in Schedule A of this By-law.

(5) The production company shall be responsible for applying for approvals, authorisations, and permits that may be required in terms of all relevant–

- (a) international treaties of which the state is a signatory;
- (b) national legislation;
- (c) provincial legislation; and
- (d) municipal legislation.

(6) Upon receipt of an application for a permit, the Durban Film Office must issue written confirmation of acknowledgement of receipt of the application within 48 hours;

(7) The Durban Film Office must-

(a) request any person who intends to carry out or conduct a film production assignment to provide notification letters to businesses, occupants, residents, vendors or adjacent properties notifying them of the activity intended; and

(b) instruct such person to provide proof that the notification letters were served accordingly to all affected individuals and businesses.

(8) The notification letters as envisaged in subsection 7, must include-

(a) full particulars of the name, address, occupation and contact details of the permit holder;

(b) full particulars of the person who will be in charge of the filming, if such a person is not an applicant;

(c) full details of such locations where the filming is intended to be carried out, the proposed starting and finishing times and the number of persons, vehicles, implements or other apparatus that will be used; and

(d) general details of-

(i) the filming activities to be carried out;

(ii) roads or other municipal services that might be temporarily closed during the shoot; and

(iii) contacts of the Durban Film Office in case of any need to enquire about the film.

(9) All applications for filming may be approved by the Durban Film Officedepending on the nature, the risk and size of the film as it may be determined in terms of the Schedule A.

(10) TheDurban Film Officemay modify the time period for assessment and response of an application for a film permit as set out in Schedule A of this By-law, where the nature of the application demands coordination of 'unusual' requests.

(11) The Durban Film Officemust notify accordingly any person who has applied for a film permit if the times for assessment and response are modified in terms of subsection 10.

- (12) The Durban Film Officemust consider any application for filming and may-
 - (a) approve it subject to conditions;
 - (b)request that additional information be furnished within a specified time frame; or
 - (c) reject the application and provide reasons thereof.

Filming on roads

6.(1) Any person who intends to use National or Provincial roads that are situated within the Municipality for filming, must file such request with the Provincial Department of Transport as well as the South African National Roads Agency Limited for consideration, clearance and approval.

(2) Any application referred hereto in terms of subsection (1), after it has been approved by the said agencies, must be submitted to eThekwini Metropolitan Police Service where such approval by the said agencies may affect the flow of traffic within the municipality.

(3) An authorisation to film on a municipal road by any person, must be submitted to eThekwini Metropolitan Police Serviceand must include the following information:

- (a) a proposed plan and diagram indicating the actions to be taken by the film company to minimize risks to motorists and traffic flow;
- (b) the nature and extent of traffic management required;
- (c) a clear identification on the impact on traffic flow;
- (d) alternate traffic routes;
- (e) the impact on residents;

- (f) the impact on businesses; and
- (g) the date and time that the filming is set to take place.

Children on Set

7. (1) Any person who intends to employ a child performer on set must-

- (a) comply with the Basic Conditions of Employment Act, 1997 (Act 75 of 1997); and
- (b) obtain authorisation where applicable.

(2) Any person that has been granted permission by the National Department of Labour to use a child performer on set must–

(a) attach such permission with the application for filming; and

(b) produce as proof, the consent by either the parents of the child or the legal guardian.

Procedure for use of animals on set

8.(1) Any person who intends to use animals in a film shoot mustcomply with legislation regulating keeping and use of animals.

(2) The Municipality may consult the services of the local animal welfare organisations to assess proposed filming involving the use of animals when necessary.

Special effects

9.(1) The production company must inform the Durban Film Officeof any special effects, stunts and fireworks that will be used during the film production assignment.

(2) A letter of permission issued by the South African Police Service to use guns, ammunition, explosives, flammable liquids, or incendiary devices must be submitted to the Durban Film Office by the production company on application for the permit.

(3) The permit holder must ensure that a warrant officer of the South African Police Service, Emergency Medical Rescue Services and an authorised official from the Fire Department, is on set where there is a use ofspecial effects, stunts or guns. (4) Any person who intends to use fireworks in a film shoot must obtain authorisation from the Chief Inspector of Explosives of the South African Police Service and comply with all the requirements as set out in terms of the Explosives Act, 1956 (Act No.26 of 1956) and any by-law of the Municipality regulating the use of fireworks.

(5) Any person who intends to use remotely piloted aircrafts while filming for commercial outcome, interest or gain must register such aircraft with the South African Civil Aviation Authority and comply with part 101 of the South African Civil Aviation Regulations, 2011.

Filming in Environmental Sensitive Areas

10.(1) The Durban Film Office may require the production company to conduct an environmental impact assessmentor compile and implement an Environment Management Programme if the Municipality deems the film shoot to have a potential adverse impact on the environment.

(2) This By-law does not absolve the production company from complying with any other applicable national or provincial environmental legislation.

(3) Any person who intends to conduct filming on adjacent or in close proximity to an environmental sensitive area may be required to –

(a) compile and implement an Environmental Management Programme, where such filming is a micro, small or medium shoot; or

(b) conduct an Environmental Impact Assessment, where such filming is a large or very large shoot.

(4) The Environmental Management Programme or Environmental Impact Assessment referred to in subsection (3), must be submitted to eThekwini Municipality: Environmental Planning and Climate Protection Department for approval.

(5) Where an environmental authorisation is required in terms of the National Environmental Management Act, 2007 (Act No. 7 of 2007), its Impact Assessment Regulations and listing notices or specific environmental management Acts, this may be submitted in lieu of the Environmental Impact Assessment or Environmental Management Programme in terms of this By-law.

(6) The Municipality may require compliance with any norm or standard for film shooting in environmentally sensitive areas.

(7) The Municipality may prohibit filming in certain conservation areas having significant and sensitive biodiversity attributes.

Use of Municipal Services

11.(1) TheDurban Film Office or the production company may request the services of the Municipal departments on setincluding–

- (a) Disaster Management;
- (b) Health;
- (c) Metropolitan Police Service;
- (d) Fire;
- (e) Cleansing and Solid Waste; or
- (f) any other relevant department.

(2) The Durban Film Office may prescribe a fee, charge or tariff for the use of Municipal services as provided in terms of subsection (1) and such fee, charge or tariff will be payable by the production company.

Use of Municipal Property

12. Any person who intends to use municipal buildings and facilities for filming may do so in terms of the Municipality's by-law regulating the use of municipal premises and facilities.

Duty of permit holder, location manager or nominated authority

13. The permit holder, location manager or nominated authority must –

(a) be present on set at all times;

(b) produce the film permit on demand by the Durban Film Office or an authorised official;

(c)ensure that there is minimum disruption to businesses, residents and institutions during the film production assignment;

(d) ensure proper site security and safety;

(e) ensure that waste generated by the film production assignment is dealt with in accordance with the Municipality's by-law regulating waste removal;

(f) advise the Durban Film Office of the name, position, organisation, address, telephone number, fax number and e-mail address of the location manager should there be any change in this information as identified in the film permit;

(g)ensure that safety officers are on set and all relevant health and safety permits are available;

(h) ensure that the area has been left in a neat and tidy condition at the end of each shoot;

(i) advise if there are any changes or deviation in filming or conditions as per the approved permit; and

(j) ensure that all those involved in filming comply with the Municipality's By-laws at all times.

Insurance

14.(1) The production company must provide evidence to the satisfaction of the Municipality of appropriate–

(a) indemnity cover against third party liability claims; and

(b) specialised risk insurance inter alia, blanket liability or work cover, where stunts, special effects, pyrotechnics or any other activity which may put the public at risk is involved.

(2). The Municipality shall not be liable for damages or compensation arising from filming or film-related activities conducted by the production company or anything lawfully done in good faith by the Municipality or any authorised official thereof in terms of this By-law.

Prohibitions

15.(1) A permit holder must not do or permit to be done anything which may-

- (a) constitute a nuisance;
- (b) cause damage to any property;
- (c) cause injury to the occupants of neighbouringor adjacent premises; or

(d) constitute a breach of any by-law, or other legislation or rules of any other competent authority including those pertaining to special events, parks, cemeteries, traffic, signs, parking and noise.

- (2) A film permit is not transferable from one-
 - (a) person to another;
 - (b) event to another;
 - (c) date and time to another; or
 - (d) location to another,

without the written permission of the Municipality.

(3) Any film permit issued in terms of this By-law is only applicable for that film and will expire as prescribed on the permit issued.

Compliance notice

16.(1) The Durban Film Office may issue a compliance notice to any person who has contravened any provisions of this By-law or a condition of the permit.

(2) A compliance notice contemplated above must-

(a) identify the person to whom it is addressed to;

(b) indicate the provision of the relevant By-law that is being contravened or will be contravened if the condition is allowed to continue;

(c) indicate the steps the person must take and the period within which such steps must be taken to rectify the contravention; and

(d) direct the person's attention to the following:

(i) that the person could be prosecuted for and convicted of an offence;

(ii) that on conviction, the person will be liable for the penalties as provided for; and

(iii) that in addition to any fine which may be imposed, the Municipality may recover any costs it may have incurred in rectifying the contravention, as provided for under section 17.

(3) If the person, on whom a notice was served in terms of subsections(1), fails to comply with the requirements of the notice, the Municipality must—

(a) immediately stop the filming or cause suchfilming to cease;

(b) charge the permit holder, location manager or person in charge of filming in terms of section 19 of this By-law; and

(c) confiscate material used for filming in compliance with the Criminal Procedure Act, 1977(Act No. 51 of 1977).

Recovery of Costs

17. (1) If a permit holder, location manager or nominated authority contravenes any provision of this By-law and fails or refuses to cease the contravention, or to take steps to rectify thecontravention, the Durban Film Office may take those steps itself and recover the costs from the permit holder, location manager or nominated authority.

(2) The costs referred hereto in subsection (1) is in addition to any fine which may be imposed on the permit holder, location manager or nominated authority.

(3) The Durban Film Officeacting in terms of subsection (1) is discretionary and dependant on-

(a) each case of non - compliance; and

(b) it having the necessary resources available to act under such circumstance,

:Provided that subsection (1) does not create a positive duty on the Municipality to take steps to rectify every case of non-compliance.

Right of Entry and inspection

18.(1) An authorised official of the Municipality may, for any purpose connected with the enforcement of this By-law, at all reasonable times and without prior notice enter any public or private place –

(a) where a film production assignment is being carried out; or

(b) if he or she has reasonable grounds to suspect that a film production assignment is being carried out,

in order to carry out such examination, inquiry or inspection as he or she may deem necessary.

Offences

19.(1) A person commits offence if he or she-

- (a) contravenes any provisions of this By-law;
- (b) terminates or allows the insurance to lapse or fails to notify the Municipality if such insurance is still in existence as required by section 14 of this By-law;
- (c) provides the Municipality with false information;

(b) contravenes any conditions, restrictions or prohibitions imposed in terms of this Bylaw or the film permit;

(c) obstructs, hinders, or in any manner interferes with an authorised official who is acting or entitled to act in terms of this By-law; or

(d) fails to obey any lawful instruction or direction given to him or her in terms of this By-law.

Penalties

20.(1) Any person who is convicted of an offence under this By-law shall be liable to a fine of an amount not exceeding R100 000 or to imprisonment for a period not exceeding 5 years, or to both such fine and imprisonment.

(2) In the case of a continuing offence, an additional fine of an amount not exceeding R500.00 or imprisonment for a period not exceeding 10 days, for each day on which such offence continues or both such fine and imprisonment, will be imposed.

Delegations

21.(1) Subject to the Constitution and applicable national and provincial laws, any-

- (a) power, excluding a power referred to in section 160(2) of the Constitution;
- (b) function; or
- (c) duty,

conferred, in terms of this By-law, upon the Council, or on any of the Municipality's other political structures, political office bearers, councillors or staff members, may be delegated or sub-delegated by such political structure, political office bearer, councillor, or staff member, to an entity within, or a staff member employed by, the Municipality.

(2) The delegation in terms of sub-section (1) must be effected in accordance with the system of delegation adopted by the Council in accordance with section 59(1) of the Local Government: Municipal Systems Act, 2000 (Act No.32 of 2000), subject to the criteria set out in section 59(2) of said Act.

(3) Any delegation contemplated in this section must be recorded in the Register of Delegations, which must contain information on the-

- (a) entity or person issuing the delegation or sub-delegation;
- (b) recipient of the delegation or sub-delegation; and
- (c) conditions attached to the delegation or sub-delegation.

Appeals

22.(1) A person whose rights are affected by a decision taken by an authorised official in terms of this By-law may appeal against that decision in terms of the Appeals provision contained in the Local Government: Municipal Systems Act, 2000 (Act No. 32 of 2000) by giving written notice of the appeal and reasons to the municipal manager within 21 days of the date of the notification of the decision.

(2) Where a conviction has been secured by a court of law and the accused wishes to appeal such conviction, the appeal must take place in terms of the court's appeal process.

Short title and commencement

23. This By-law is called the eThekwini Municipality: Film By-law, 2018 and takes effect six months from the date of the publication thereof or on such earlier date as may be determined by the publication of a commencement notice in the Provincial Gazette.

SCHEDULE A

TIME FRAMES FOR PERMIT APPLICATION ASSESSMENT AND RESPONSE

Туре	Size	Minimumassessment and response timeframes
Micro shoot	8 or less cast and crew, 1-3 vehicles and no traffic intervention required	24 hours or less
Small shoot	9 – 15 cast and crew, 4-6 vehicles and no traffic intervention required	24 hours or less
Medium shoot	16 – 30 cast and crew, 11- 30 vehicles	48 hours
Large shoot	31 – 60 cast and crew, 16- 30 vehicles	48 hours
Very large shoot	More than 60 people, more than 31 vehicles	Longer than 48 hours

ISAZISO SOMPHAKATHI

UMTHETHO KAMASIPALA WEZAMAFILIMU KA-2018

LESI ISAZISO sokuthi uMkhandlu kaMasipala waseThekwini usuthathe isinqumo ngokwesigaba 12 soMthetho Wohulumeni Basekhaya, i-Municipal Systems Act (uMthetho ongunombolo 32 ka-2000), sokushaya uMthetho kaMasipala Wezamafilimu, ka-2018 oqukethwe lapha ngezansi.

Mnu. S.C. Nzuza iMenenja yeDolobha

City Hall Dr Pixley Ka-Isaka Seme Street Durban

Usuku: 2018-08-30

UMASIPALA WASETHEKWINI: UMTHETHO KAMASIPALA WEZAMAFILIMU, KA-2018



Uphasiswe uMkhandlu mhla ka: 2018-06-28

UMTHETHO KAMASIPALA WEZAMAFILIMU, 2018

Wokuhlela nokulawula ukuqoshwa kwamafilimukuMasipala waseThekwini, wokuhlinzekela umhlahlandlela wazo zonke izinhlobo zokuqoshwa kwamafilimu ezingenzeka endaweni engaphansi kukaMasipala waseThekwini kanye nokuhlinzekela okunye okuphathelene nakho.

ISENDLALELO

NJENGOBAuMasipalaunegunya elisemthethweni, futhi enelungelolokulawula izindaba zohulumeni basekhayaezibalulwekwiNgxenye B kaSheduli 4 no-5 eziphathelene nezokuvakasha kumasipala, izakhiwo zikamasipala, izindawo zomphakathi kanye nokulawula izinto eziwuhlupho emphakathini;

NJENGOBA uMasipala ulihlonipha iqhaza elibanjwe imboni yezamafilimu emnothweni waseThekwini;

NJENGOBA uMasipala ulemukelauhlelo lokuthuthukiswa kwezamafilimu ngendlela ehlelekile ezindaweni ezingaphansi kukamasipala, kumele kuphinde kubhekelelwe –

- (a) ukugqugquzelwa kokuthuthukiswa komphakathi nezomnotho;
- (b) ukukhuthazwa kwezindawo eziphephile nezinempilo;
- (c) ukuhlela kukamasipala;
- (d) ukufunda nokuthuthukisa amakhono abantu; kanye
- (e) nokuphathwa kwezindawo zomphakathi nemigwaqo yomphakathi;

NJENGOBA uMasipala ubona kunesidingo sokuba kugqugquzelweukukhula kukaMasipala waseThekwini njengesikhungo ezinezihlelo ezinhlobonhlobo, esiqhamuka namasu amasha nesinokonga ezinhlelweni zaso ezahlukahlukene eziphathelene nezobumnandi nezokusakaza, lapho umkhakha wezamafilimu nezokusakaza uyoba negalelo elibonakalayo emnothweni nasekugqanyisweni kukaMasipala waseThekwini nezakhamuzi zawo emhlabeni jikelele;

NJENGOBA uMasipala uzibophezele ukuhlelela ukucutshungulwa kwezicelo zezimvume zokuqopha amafilimu ezindaweni zikamasipala; nokuqinisekisa ukuthi lokho kuhlela kwenzeka eHhovisi laseThekwini Lezamafilimu elingaphansi koMnyango wakwa Economic Development Investment Promotion ongena ngaphansi kweKlasta yakwa Sustainable Development and City Enterprise,

NJENGOBAuMasipala usibona isidingo sokwakha ubambiswano nokusebenzisana phakathi kwabantu ababambe iqhaza kule mboniabakumasipala nabasemhlabeni jikelelenokuxhumanisa kanjalo nokwakha ubudlelwano phakathi kwezinhlelo zesifundazwe nezikazwelonke;

NJENGOBA uMasipala ehlose nokuqhubeka ngokuhlinzeka ngezinsiza, esebenzisa iHhovisi laseThekwini Leazamafilimu, ukusebenza izicelo zokwenza amafilumu, futhi ebe ezama ukusebenza ngaphansi kwezimiso zoMthethosisekelo kanye neminye imithetho esebenzayo;

NANJENGOBAuMasipala ehlose ukuqhubeka nokuhlinzeka ngosizolokufakwa kwezicelo zokuqopha amafilimu, ngesikhathi esifanayo kulandelwa imigomo yoMthethosisekelo neminyeimithetho esebenzayo njengamanje;

MANJE NGAKHO-KE,uMkhandlu kaMasipala waseThekwini, ngokwesigaba 156 sifundwa noSheduli 4 iNgxenye B no 5 iNgxenye B zoMthethosisekelo weRiphabhlikhiyaseNingizimu Afrika, futhi sifundwa nesigaba 11 soMthetho Wohulumeni Basekhaya Wezihlelo Zomasipala, 2000 (uMthetho No. 32 ka 2000), ushaya lo Mthetho kaMasipala olandelayo:

OKUQUKETHWE

- 1. Izincazelo
- 2. Ukuhunyushwa koMthetho kaMasipala
- 3. Ukusebenza koMthetho kaMasipala
- 4. Ukulawulwa kokuqoshwa kwamafilimu
- 5. Isicelo sokuqopha ifilimu
- 6. Ukuqopha ifilimu emigwaqeni
- 7. Izingane ekuqoshweni kwamafilimu
- 8. Inqubo yokusebenzisa izilwane ekuqoshweni kwamafilimu
- 9. Izithombe zokuzakhela
- 10. Ukuqopha ifilimu ezindaweni ezizwelayo ngokwemvelo
- 11. Ukuhlolwa Komthelela Emvelweni

- 12. Ukusetshenziswa kwamasevisikaMasipala
- 13. Ukusetshenziswa kwempahla kaMasipala
- 14. Ijokalomnikazi wemvume umenenja wendawo noma oqokiwe onegunya
- 15. Umshwalense
- 16. Okungavunyelwe
- 17. Isaziso sokuthobela umthetho
- 18. Ukukhokhiswa izindleko
- 19. Ilungelo Lokungena Nokuhlola
- 20. Amacala
- 21. Izinhlawulo
- 22 Ukudluliselwa kwamandla
- 23. Ukudluliswa kwecala
- 24. Isihloko esifingqiwe nokuqala kokusebenza komthetho kamasipala

ISheduli A: Izikhathi

Izincazelo

1.Kulo Mthetho kaMasipala, ngaphandle uma ingqikithi isho okwehlukile –

"umsebenzi ogunyaziwe"kushiwo umuntu ogunyazwe ukuba aqinisekise ukulandelwa kwezinhlinzekozalo Mthetho kaMasipala, okubandakanya phakathi kokunye –

(a) iphoyisa lomthethookukhulunywe ngalo esigabeni 334 soMthetho Wenqubo Yokuqulwa Kwamacala Obugebengu, 1977 (uMthetho No. 51 ka 1977);

(b) iPhoyisa loMkhandlu noma likaMasipala njengoba kuhlinzekwe eMthethweni Wamaphoyisa aseNingizimu Afrika, 1995 (uMthetho No. 68 ka 1995); kanye

(c) nalabo basebenzi, ama-ejenti, okudluliselwe kubo amandla, izithunywa kanye nabaqashwe ngumasipala njengoba besuke begunyazwe umasipala ukwenza lokhu: Kuncie ekutheni uma inhloso kungukusesha noma ukushaqa impahla, uma lowo muntu engelona iphoyisa lomthetho,kumele lowo muntu aphekezelwe yiphoyisa lomthetho;

"ingane"kushiwo noma yimuphi umuntu oneminyaka engaphansi kweyi-18 kanti igama"izingane"linencazelo efanayo;

"ingane engumlingisi" kushiwo ingane eneminyaka engaphansi kweyi-18 eqashiwe noma enenkontileka yokulingisa noma yokuvela kumabonakude noma emdlalweni wasetiyetha, noma emsakazweni noma emdlalweni kamabonakude noma emdlalweniothi mawube njalo oyisikhangiso;

"indawo esogwini" kushiwoizindawo ezisogwini kumasipala osogwini lolwandle;

"**UMthethosisekelo**"kushiwo uMthethosisekelo weRiphablikhi yaseNingizimu Afrika ka 1996;

"**DMOSS**" kushiwoiDurban Metropolitan Open Space System, uhlelo lwezindawo ezivulekile ezifaka nezindawo zezinga eliphezulu lokubaluleka kwempilokwahlukana kwemvelo(ezinabanikazi noma ezomphakathi) okuhlala izinhlobo ezahlukene zemvelo ezihlanganiswe indawo evumela inhlaliswanobudlelwane enhle;

"IHhovisi LaseThekwini Lezamafilimu" kushiwo ihhovisi likaMasipala waseThekwini elingaphansi kweCluster Yokuthuthukiswa Komnotho futhi elibhekele izinto ezithinta ezamafilimu kanye nokuqoshwa kwamafilimu kanti igama "IHhovisi Lezamafilimu" linencazelo efanayo;

"ukuhlola umthelela kwezemvelo" kusho uhlelo lokuhlonza, ukuhlaziya kanye nokubika umthelela kwezemvelo ohambisana nalowo msebenzi wentuthuko ehlongozwayo;

"uhlelo lokusingatha ezemvelo" kusho uhlelo olunikeza incazelo yezindlela nezinqubo zokubhekana kanye nokwalusa imithelela, futhi oluqukethe izinhloso namathagethi ezemvelo adingekayo ukunciphisa noma ukuqedanya imithelela emibi kwezemvelo;

"izindawo ezizwelayo ngokwemvelo" kusho izindawo ezingumhlaba namanzi ezinemvelo engathunazekile noma ezinomsebenzi osemqoka kwezemvelo nokuphilisana kwayo, kanye nezakhiwo nomhlaba obaluleke kakhulu ukuba ungavikelwa ukuze kusizakale isizukulwane esizayo sabantu nemvelo kuMasipala waseThekwini, futhi zifaka: -

- (a) Izindawo ezivulekile ezingena kwi DMOSS, ezibonakala njengezisemqoka emvelweni nempilokwahlukana kwayo;
- (b)Amaxhaphozi;
- (c) Imifulanotshalovikelo lwezindawo;
- (d) Izinkwazi;

(e)Izizalo zemifula;

- (f) Uhlelo lwezindunduma zasogwini,usebe olunamatshekanye nezindawo ezicashe emagagasini;
- (g)Izindawo zikaMasipala ezongiwe; kanye neziza ezisemqoka ngokomlando namasiko kuMasipala waseThekwini; kanye
- (h) Nezisa ezisemqoka emlandweni nasemasikweni kuMasipala waseThekwini.

"ukuqopha ifilimu"kushiwo ukuqopha izithombe ezinyakazayo noma ezimile, kungaba yifilimu noma ividiyo, ngedijithali nanoma yiziphi ezinye izindlela, kanye nazo zonke izinto ezithinta amafilimu kodwa akubandakanyi–

(a) ukuqoshwa kwevidiyo yomshado noma eminye imicimbi yangasese okwenziwa kuyo ividiyo yalabo ababambe iqhaza kuphela;

(b) ukuqopha izingxoxo emgwaqeni, imibuthano yabemithombo yezindaba noma ukuqopha izindaba ezenzekayo ezizosakazwa okubandakanya izintatheli, abathatha izithombe bephephandaba, abezindaba noma abamaphephandaba, abashicileli noma abasakazayo nabacoshela izindaba ezithinta bona, izigemegeme ezisezindabeni nalezo ezithinta umphakathi;

(c) amavidiyo emindeni;

(d) ukuqopha ifilimuyasestudiyo; kanye

(e) nokuqopha ifilimu, okungaba izithombe ezinyakazayo noma ezimile, okwenziwaezindaweni ezizimele, noma emabhilidini azimele, okubandakanya izindawo ezivulekile okungadingeki indawo yokupaka noma amasevisi kahulumeni,

kanti amagama**"ukuqoshwa kwefilimu**" noma"**umsebenzi wokuqoshwa kwefilimu**" anencazelo efanayo;

"**imisebenzi ephathelene nezamafilimu**"kushiwoyonke imisebenzi ehambisana nokuqoshwa kwamafilimu ebandakanya phakathi kokunye –

(a) ukuphazamiseka kokuhamba kwezimoto emigwaqeni yomphakathi,
 ezindawenizokupaka zomphakathi noma zabahamba ngezinyawo onqenqemeni
 lwemigwaqo ngenhloso yokuqopha ifilimu;

(b) ukunqamulisa izintambo zikagesi noma amakhebuli onqenqemeni lomgwaqo noma emigwaqeni yomphakathi ngenhloso yokuqopha ifilimu;

 (c) okwenziwa emabhishi, esihlabathini solwandle nasezindaweni okuqoshelwa kuzo ezisogwini, izindawo zomphakathi, izindawo zezimoto, izinkundla zezemidlalo ngenhloso yokuqopha ifilimu; (d) ukusebenzisa amajeneretha, izitende zamakhamera noma onodoli onqenqemenilomgwaqo lapho kuhamba khona abantu, emigwaqeni yomphakathi noma ezindaweni zokupaka zomphakathi ngenhloso yokuqopha ifilimu;

(e) imisebenzi ephazamisa izindawo zokupaka zomphakathi kanye nezindawo zomphakathi ezivulekile nezindawo ezivikelelwe zemvelo ngenhloso yokuqopha ifilimu;

(f) ukuqopha ifilimu ezoba nomsindo nokungcoliseka komoya;

(g) ukusebenzisa izilwane lapho kuqoshwa ifilimu;

(h) ukuqoshwa kwefilimu okuzoba nomthelela empahleni kamasipala; kanye

(i) nanoma yikuphi okunye uMasipala anganquma ukuthi kwenziwa ngenhloso yokuqopha ifilimu;

"imvume yefilimu"kushiwo imvume ekhishwa ngokwesigaba 5 salo Mthetho kaMasipala;

"indlela yokuziphatha endaweni yokuqopha"kushiwoimikhombandlelaebophezela futhi esebenza kuwona wonke umuntu oyingxenye yokuqoshwa kwefilimu eqoshwayo endaweni ethile kuMasipala waseThekwini;

"imenenja yendawo yokuqopha"kushiwo ilungu labaqophi befilimu elinejoka-

(a) lokuthola nokuqinisekisa ukutholakala kwezindawo ezizosetshenziswa;

(b) lokuthola zonke izimvume zokushisaumlilo, zamaphoyisa nezinye izimvume zikahulumeni; kanye

(c) nokudidiyela zonke izidingo ukuze kuqoshwe ngempumelelo ifilimu,

futhi elingubuso bokuqoshwa kwefilimu emphakathini futhi okuyilo eliyobhekana nakho konke ukukhuluma okungavela ngenxa yomthelela wokuqopha emphakathini;

"**umkhandlu kamasipala**" noma"**umkhandlu**"kushiwo umkhandlu kamasipala waseThekwini, umkhandlu kamasipala okukhulunywe ngawo esigabeni 157(1) soMthethosisekelo;

"impahla kamasipala"kushiwo impahla eqashiswa, elawulwa noma okungekaMasipala;

"uMasipala"kushiwo uMasipala waseThekwini, uMasipala oseMkhakheni A njengoba kuvela esigabeni 155 (1) soMthethosisekelo weRiphabhlikhi yaseNingizimu Afrika;

"incwadi yesaziso" kushiwo incwadi ekhishwe umninimvume noma inkampani eqophayoayinikezaizakhamizi noma abamabhizinisi endaweni lapho kuzoqoshwa khona ifilimu, ebazisa ngenhloso yokuzoqopha ifilimu kanti "incwadi yokubambisana" inencazelo efanayo;

"umninimvume"kushiwo lowo onikwe imvume yokuqopha ifilimu ngokwalo Mthetho kaMasipala;

"umuntu"kushiwo umuntu phaqa noma umuntu ngeso lomthetho, kubandakanya uhlaka lombuso;

"imali enqunyiwe" kushiwo izimali ezikhokhwayo noma amatharifuanqunywe noma abekwenguMasipala akhokhelwa ukuqoshwa kwamafilimu ngokoMthetho Wohulumeni Basekhaya Wezinhlaka Zomasipala, 2000 (uMthetho No. 32 ka 2000);

"inkampani eqophayo"kushiwo inkampani eyenza imisebenzi yokuqopha emikhakheni ehlukene njengakumafilimu, umabonakude, umsakazo, imidlalo yasesitejinakwezobuciko bekhompyutha kanti igama"inkampani eqopha ifilimu" linencazelo efanayo;

"indawo yomphakathi"kushiwo noma yisiphi isigcawu, ipaki, inkundla yokuzithokozisa, inkundla yezemidlalo, umzila noma indawo evulekile –

(a) uma umhlaba usikwe noma ukudwetshwe waba yiziza,

ohlinzekelwe noma obekelwe ukusetshenziswangumphakathi, ngabanikazi bawo nomangabanelungelo lokuwusebenzisa, kungakhathalekile ukuthi ukhonjisiwe epulanini eyejwayelekile, ipulani yokusikwa iziqephu komhlaba noma kwibalamdwebo;

(b) enikelwe ukuze isetshenziswengumphakathi nganoma yisiphi isikhathi;

(c) ekade isetshenziswa umphakathi ngaphandle kokuphazamiseka esikhathini esiyiminyaka engama-30; noma

(d) nganoma yisiphi isikhathi emenyezelwe noma ekhishwe uMasipala noma abanye abanegunya;

"izithombe ezinongiwe"kushiwoizithombe ezingelona iqiniso ezakhelwe ifilimu ngemidwebo yokuzakhela, amakhamera noma ezakhiwe kwikhompyutha;

"isigemegeme"kushiwo isenzo esingejwayelekile nokungelula ukusenza noma isenzo okudingeka ikhono elithilelobuciko ikakhulukazi kumabonakude, ethiyetha esinema noma kwifilimu; futhi

"izicelo ezingajwayelekile"kushiwo ukufaka isicelo semvume yokuqopha ifilimu esingale kwendlela ejwayelekile yokuqopha ifilimu esizodinga ukubonisana okwengeziwe neminyango kahulumeni, imiphakathi kanye nemikhombandlela elawulayo.

Ukuhunyushwa koMthetho kaMasipala

2. Uma kuba nokushayisana kokushiwo ngumbhalo ohunyushiwe walo Mthetho kaMasipala nowesiNgisi, kuyosebenza owesiNgisi.

Ukusebenza koMthetho kaMasipala

3.(1) Lo Mthetho kaMasipala usebenza kukho konke ukuqoshwa kwamafilimu okwenziwa endaweni engaphansi kukaMasipala waseThekwini.

(2) Uma ukuqopha ifilimu noma imisebenzi ephathelene nezamafilumu kwenziwa yinkampani eqophayo endaweni engena ngaphansi kweNgonyama Trust Board, inkampani eqophayo kumele yazise iNkosi yakuleyo ndawo ukuze ithole imvume kuyo.

(3) Imvume okukhulunywa ngayo esigatshaneni (2), kumele yaziswe iHhovisi laseThekwini Lezamafilimu kusasele izinsuku ezintathu ngaphambi kokuba kuqale ukuqoshwa kwefilimu.

Ukulawulwa kokuqoshwa kwamafilimu

4.(1) Akukho muntu oyoqopha ifilimu endaweni kamasipala noma endaweni yomphakathi-

- (a) ngaphandle kwemvume esemthethweni ekhishwe yiHhovisi laseThekwini Lezamafilimu nome ekhishwe egameni likaMasipala;
- (b) ngaphandle kokulandela noma yimuphi umthetho osebenzayo;

(c) nangaphandle uma enza ngokulandelaimigomo nemibandela, eyobekwa nguMasipala kuncike esigatshaneni(2).

(2) Okushiwo yisigatshana (1) kuyasebenza futhinasemisebenzini ephathelene nokuqoshwa kwamafilimu endaweni kamasipala noma endaweni yomphakathi ngisho lapho kuqoshwa ifilimu endaweni okungeyona ekamasipala noma eyomphakathi.

(3)UMasipala ungasebenzisa amandla akhe okungena noma okungenelela ngesikhathi kuqoshwa ifilimu uma kunesimo esiphuthumayo.

Ukufaka isicelo sokuqopha ifilimu

5.(1) Noma ngubani ofisa ukuqopha ifilimu kuMasipala waseThekwini kumele afake isicelo eHhovisi LezamafilimuLaseThekwini.

(2) Isicelo sokuqoshwa kwefilimu kumele sifake phakathi kokunye, le mininingwane engezansi:

- (a) ifomu lesicelosemvume yokuqopha ifilimu;
- (b) umshwalense wezindleko ezingadaleka emphakathini;
- (c) ifomu elinquma ingcuphe elindelekile;
- (d) ikhophi esayiniwe yendlela yokuziphatha endaweni yokuqopha;
- (e) ifomu lokuzihlangula;
- (f) isaziso esikhishelwe izindawo ezingomakhelwane;

(g) ubufakazi bokukhokhwa kwemali okukhulunywe ngayo esigatshaneni (3) uma kudingekile; kanye

(h) nanoma yimiphi eminye imininingwane noma ulwazi olungadingwa yiHhovisi Lezamafilimu LaseThekwini kuye ngobunjalo bokuqopha.

(3) iHhovisi laseThekwini Lezamafilimulingacela noma ubani ofisa ukuqopha ifilimu endaweni kamasipala noma yomphakathi ukuba akhokhe imali ethile ukuze akwazi ukwenza lokho kuqopha kuMasipala waseThekwini.

(4) Isiphi isicelo sokuqopha ifilimu okukhulunywe ngaso esigatshaneni (1) esifakwa yinoma imuphi umuntu, kumele sihanjiswe kumsebenzi ogunyaziwe ngokulandelaizikhathi ezibekwe kuSheduli A walo Mthetho kaMasipala.

(5) Inkampani eqophayoinejoka lokufaka isicelo sezimvume, ukugunyazwa namaphemithi okuyodingeka ngokuhambisana nazo zonke –

(a) izivumelwano zomhlaba lapho izwe eliyilungu elisayinile khona;

- (b) imithetho kazwelonke;
- (c) imithetho yesifundazwe;
- (d) nemithetho kamasipala.

(6) Uma selamukele isicelo semvume, iHhovisi laseThekwiniLezamafilimu kumele libuyiseleimpendulo ebhalwe phansi yokuthi lisamukele isicelo engakedluli amahora angu-48 ejwayelekile okusebenza;

(7) IHhovisi laseThekwini Lezamafilimu kumele-

(a) ucele noma ngubani ofisa ukuqopha ifilimu ukuba anikeze abamabhizinisi, abahlali, izakhamuzi, abadayisi noma abasendaweni engomakhelwaneincwadi yesazisoebazisa ngokuzokwenziwa; bese

(b) eyalela lowo muntu ukuba alethe ubufakazi bokuthi izincwadi zesaziso uzihambisile kubo bonke abathintekayo kanye nabamabhizinisi.

(8) Izincwadi zesazisookukhulunywe ngazo esigatshaneni 7, kumele zibhalwe -

(a) imininingwane egcwele yegama, ikheli, umsebenzi kanye nemininingwane yomninimvume.

(b) imininingwane egcwele yalowo oyoqopha ifilimu, uma lowo muntu kungeyena umfakisicelo;

(c) imininingwane ephelele yalezo zindawo okuhlelwe ukuba kuqoshwe kuzo ifilimu, izikhathi okuhlelwe ukuba kuqalwe nokuzoqedwa ngazo kanye nesibalo sabantu, izimoto, nokunye okuzosetshenziswa;

(d) nemininingwane ejwayelekile -

(i) yezinto ezizokwenziwa lapho kuqoshwa ifilimu;

 (ii) imigwaqo noma amanye amasevisi kamasipala azovalwa okwesikhashana ngesikhathi kuqoshwa;

(iii) nemininingwane yokuxhumana yeHhovisi Lezamafilimu LaseThekwini uma kukhona isidingo sokubuza ngefilimu.

(9) Zonke izicelo zokuqopha ifilimu zingagunyazwa yiHhovisi laseThekwini Lezamafilumukuncike ekutheni ngezanhloboni, ingcuphe kanye nobungako befilimu njengoba kunqunyiwe ngokukaSheduli A.

(10) IHhovisi laseThekwini Lezamafilimulingashintsha isikhathi sokucubungula nokuphendula isicelo sokuqoshwa kwefilimu njengoba kubekiwe kuSheduli A walo Mthetho kaMasipala, uma uhlobo lwesicelo luhlanganisa nezicelo 'ezingejwayelekile'.

(11) iHhovisi laseThekwini Lezamafilimu kumele lazise lowo ofake isicelo semvume yokuqopha ifilimu uma izikhathi zokucutshungulwa nokuphendulwa kwesicelo sakhe seziguquliwe njengoba kushiwo esigatshaneni 10.

(12) UMasipala kumele ucubungule noma yisiphi isicelo sokuqopha ifilimu futhi -

- (a) ungasivuma ngaphansi kwemibandela ethile;
- (b)ungacela ukuthi kulethwe olunye ulwazi olwengeziwe, ngesikhathi esibekiwe; noma
- (c) usichithe isicelo bese unikeza nezizathu zalokho.

Ukuqopha ifilimu emigwaqeni

6.(1) Noma ngabe ubani ofisa ukusebenzisa imigwaqo Kazwelonke noma yeziFundazwe engaphansi kukaMasipala ukuqopha ifilimu, kumele afake isicelo eMnyangweni Wezokuthutha nakwa-South African National Roads Agency Limited ukuze sicutshungulwe, semukelwe bese sigunyazwa.

(2) Noma isiphi isicelo okukhulunywe ngaso lapha ngokwesigatshana (1), uma sesigunyaziwe yilezo zinhlaka ezifanele kumele sithunyelwe eThekwini Metropolitan Police Service uma lokho kugunyaza kwalezo zinhlaka kungaphazamisa ukuhamba kwezimoto kumasipala.

(2) Isicelo semvumeyokuqopha ifilimu emgwaqeni kaMasipala, kumele sihanjiswe eThekwini Metropolitan Police Service futhi kumele sifake lokhu okulandelayo:

- (a) uhlelo oluhlongoziwe kanye nomdwebo oveza lokho okuzokwenziwa yinkampani yezamafilimu ukwehlisa ingcuphe kubasebenzisi zimoto kanye nokuhamba kwezimoto;
- (b) ubunjalo nobungako bokulawulwa kwezimoto obudingekayo;
- (c) ukuveza okucacile ngomthelela ekuhambeni kwezimoto;
- (d) imizila okuyochezukelwa kuyo;
- (e) umthelela kubahlali;
- (f) umthelela emabhizinisini;
- (g) nosuku nesikhathi okuzoqalwa ngaso ukuqoshwa kwefilimu.

Izingane Efilimini

7. (1) Noma ngabe ubani ofisa ukusebenzisa ingane ukulingisa efilimini kumele-

(a) ahlonipheuMthetho Wemigomo Ejwayelekile Yokusebenza, 1997 (uMthetho 75 ka 1997); futhi

(b) atholeimvume uma kudingeka.

(2) Noma ngabe ubani onikwe imvume nguMnyango Wezabasebenzi Kazwelonke yokusebenzisa ingane njengomlingisi efilimini kumele –

(a) anamathisele leyo mvume encwadini yesicelo sokuqopha ifilimu; bese

(b) eveza njengobufakazi, imvume yabazali bengane noma yombheki wengane osemthethweni.

Inqubo yokusebenzisa izilwane efilimini

8.(1) Noma ngabe ubani ofisa ukusebenzisa izilwane ekuqopheni ifilimu kumele athobele nemithetho kanye nemithethonqubo ephathelene nokugcina kanye nokusebenzisa izilwane.

(2) UMasipala angacela usizo lwezinhlangano zendawo ezibhekelele inhlalakahle yezilwane ukuba zizobheka uma kuqoshwa ifilimu ebandakanya ukusetshenziswa kwezilwane uma kunesidingo.

Izithombe ezinongiwe

9.(1) Inkampani eqophayo kumele yazise iHhovisi laseThekwini Lezamafilimu nganoma yiziphi izithombe ezinongiwe, izigemegeme neziklwibhisi ezizosetshenziswa ngesikhathi kuqoshwa ifilimu.

(2) Incwadi yemvume ekhishwa yi-South African Police Service yokusebenzisa izibhamu, izithunyisi, iziqhumane, uketshezi olunga noma okuhambisana nalokhu kumele ihanjiswe eHhovisi laseThekwini Lezamafilimu yinkampani eqophayo ngesikhathi ifaka isicelo semvume.

(3) Umnikazi wemvume kumele aqinisekise ukuthi kunephoyisa le-South African Police Service, umsebenzi we-Emergency Medical Rescue Services kanye nomsebenzi ogunyaziwe ovela eMnyangweni Wezemililo, uma kuqoshwa izithombe ezinongiwe, izigemegeme noma ngezibhamu. (4) Noma ngabe ubani ohlela ukusebenzisa iziklwibhisi uma kuqoshwa ifilimu kumele athole imvume ye-Chief Inspector of Explosives of the South African Police Service bese ehlonipha zonke izidingo ezibekwe ngokoMthetho Weziqhumane ka1956 (uMthetho No.26 ka 1956) kanye neminye imithetho kaMasipala elawula ukusetshenziswa kweziklwibhisi.

(5) Noma ngabe imuphi umuntu ofisa ukusebenza indiza elawulwa ngerimothi ngesikhathi eqopha ifilimu noma isikhangiso, kumele abhalise leyo ndiza kwa South African Civil Aviation Authority futhi athobele ingxenye 101 yeSouth African Civil Aviation Regulations, 2011.

Ukuqopha ifilimu ezindaweni ezizwelayo ngokwemvelo

10.(1) IHhovisi laseThekwini Lezamafilimu lingacela ukuba inkampani eqophayo ihlole umthelela kwezemvelo noma ihlanganise futhi isebenziswe Uhlelo Lokusingatha Ezemvelo uma uMasipala ebona sengathi ukuqoshwa kwefilimu kungase kube nomthelela omubi kwezemvelo.

(2) Lo Mthetho kaMasipala awugunyazi inkampani eqophayo ukuba ingathobeli noma imiphi eminye imithetho yezemvelo kazwelonke noma yesifundazwe.

(3) Noma imuphi umuntu ofisa ukuqopha ifilimu lapho noma maqondana noma eduze kwendawo ezwelayo ngokwezemvelo kungadingake ukuba –

(a) ahlanganise futhi asebenzisa Uhlelo Lokwengamela Ezemvelo, uma lokho kuqopha ifilimu kusezingeni elincanyana, elincane noma eliphakathi nendawo; noma
(b) Ahlole Umthetho Kwezemvelo (EIA), lapho lokho kuqopha ifilumu kusezingeni elikhudlwana noma elikhulu kakhulu.

(4) Uhlelo Lokwengamela Ezemvelo noma Ukuhlola Umthelela Kwezemvelo okukhulunywe ngakho esigatshaneni (3), kumele kuthunyelwe kuMasipala waseThekwini, emnyangweni wakwa- Environmental Planning and Climate Protection ukuze balugunyaze.

(5) Lapho kudingeka igunya ngokwezemvelo ngokuhambisana noMthetho kaZwelonke Wokusingatha Ezemvelo,uNational Environmental Management Act, 2007 (Act No. 7 ka 2007), iMithethonqubo yawo Yokuhlola Umthelela Kwezemvelo kanye nezaziso ezifanele noma imithetho ethile yokusingatha ezemvelo, indawo yalokhu ingathathwa umbiko

wokuHlola Umthelela Kwezemvelo noma Uhlelo Lokusingatha Ezemvelo ngokwalo Mthetho kaMasipala.

(6) UMasipala angadinga ukuba kuthotshelwe noma imaphi amazinga namaqophelo okuqopha ifilimu ezindaweni ezizwelayo ngokwemvelo.

(7) UMasipala angavimba ukuqopha ifilimu ezindaweni ezithile zokongiwa kwemvelo ezisemqoka ngokwemvelo nempilokwahlukana kwayo.

Ukusetshenziswa kwamasevisi kaMasipala

11.(1) IHhovisi laseThekwini Lezamafilimu noma inkampani eqophayoingacela usizo kule Minyango elandelayo kaMasipala–

- (a) owakwaDisaster Management;
- (b) owakwaHealth;
- (c) owakwaMetro Police;
- (d) owakwaFire;
- (e) owakwaCleasing and Solid Waste;
- (f) nanoma yimuphi omunye umnyango othintekayo.

(2) IHhovisi laseThekwini Lezamafilimu linganquma imali ebizwayo noma itharifu ngokusebenzisa amasevisi kaMasipala njengoba kuhlinzekelwe esigatshaneni (1) kanti leyo mali ebizwayo noma itharifu iyokhokhwa yinkampani eqophayo.

Ukusetshenziswa Kwezindawo zikaMasipala

12.Noma ngubani ohlela ukusebenzisa amabhilidi nezakhiwo zikamasipala ukuqopha ifilimu angakwenza lokho ngokulandela umthetho kaMasipala olawula ukusetshenziswa kwezindawo zikamasipala.

Amajokaomninimvume, imenenja yendawo noma umuntu oqokiwe

13.(1) Umninimvume, imenenja yendawo noma umuntu oqokiwe kumele -

- (a) abe khona zikhathi zonke lapho kuqoshwa khona;
- (b) akhiphe imvume yefilimu uma ifunwa yiHhovisi Lezamafilimu LaseThekwini noma umsebenzi ogunyaziwe;

(c)aqinisekise ukuthi kuba nokuphazamiseka okuncane emabhizinisini, kubahlali nasezikhungweni ngesikhathi kuqoshwa ifilimu;

(d) aqinisekise ukuvikeleka nokuphepha kwendawo;

(e) aqinisekise ukuthi udoti owakheke kuqoshwa uyaqoqwangokuhambisana noMthetho kamasipala wokuqoqwa kukadoti;

(f) azise iHhovisi laseThekwini Lezamafilimuigama, isikhundla, inhlangano, ikheli, inombolo yocingo, inombolo yefeksi kanye ne-imeyili yemenenja yendawo yokuqopha uma kwenzeka kuba khona ushintsho kule mininingwane njengoba ibhaliwe kwimvume yokuqopha ifilimu;

(g) aphathe izimvume ezidingekayo zezempilo nezokuphepha;

(h) aqinisekise ukuthi uma sekuqediwe indawo ishiywa ihlanzekile; futhi

(i) aveze uma kuba khona ushintsho noma ukuchezuka kwimibandela yokuqopha ifilimu ekhishelwe imvume.

(j) aqinisekise ukuthi bonke abayingxenye yefilimu bathobela lo Mthetho kaMasipala ngaso sonke isikhathi.

Umshwalense

14.(1) Inkampani eqophayo kumele ihlinzeke ubufakazi ngendlela egculisa uMasipalabokuthi

—

(a) kunekhava yomshwalense wesimangalo esifakwa wumuntu wesithathu; kanye

(b) nomshwalense wengcuphe obandakanya ikhava yawo wonke umsebenzi nezimangalo ezingaba khona, lapho kukhavwa isigemegeme, izithombe ezinongiwe, izigamekonezinye izenzo ezingabeka umphakathi engozini.

(2). UMasipala angeke athwale izindleko zokulimala noma zokunxephezela kwanoma yini engenzeka ngesikhathi kuqoshwa ifilimu noma kwenziwa imisebenzi ephathelene nezamafilimu okwenziwa yinkampani eqophayo kanye nanoma yini enye eyenziwe ngokusemthethweni noma ngesihe nguMasipala noma omunye umsebenzi ogunyaziwe kaMasipala ngakwalo Mthetho kaMasipala.

Okungavunyelwe

15.(1) Umnikazi wemvume akumele enze noma avumele noma yini –

- (a) ezokuba wuhlupho;
- (b) ezolimaza noma iyiphi impahla;
- (c) ezolimaza abahlali bezindawo ezingomakhelwane noma ezincikene; kanye

(d) nezokwephula noma yimuphi umthetho kamasipala noma eminye imithetho yanoma yibaphi abasemagunyeni okubandakanya leyo ephathelene nemicimbi ekhethekile, ezamapaki, amathuna, ezemigwaqo, izimpawu, ezokupaka nomsindo.

(2) Imvume yefilimu ayedluliselwa isuka-

- (a) komunye umuntu iya komunye;
- (b) komunye umcimbi iya komunye;
- (c) kolunye usuku nesikhathi iya kolunye; noma
- (d) kwenye indawo iya kwenye,

ngaphandle kwemvume ebhalwe phansi evela kuMasipala.

(3) Noma iyiphi imvume yefilimu ekhishwe ngokwalo Mthetho kaMasipala isebenza kuleyo filimu kuphela futhi iyophelelwa yisikhathi njengoba kuyobe kubekiwe kuleyo mvume ekhishiwe.

Isaziso sokuthobela umthetho

16.(1) UMasipala ungakhipha isaziso sokuthobela umthetho uma kunezinsolo eziqinile zokuthi lokho okushiwo yilo Mthetho kaMasipala kungenzeka kungalandelwa umnikazi wemvume noma ngumuntu obhekelele ukuqoshwa kwefilimu noma kungephulwaimibandela okungaholela ekwephulweni kwalo Mthetho kaMasipala.

(2) Isaziso sokuthobela umthetho okukhulunywa ngaso esigatshaneni (1) kumele-

- (a) sisho lowo muntu esibhekiswe kuye;
- (b) siveze umyalelo woMthetho kaMasipala owephuliwe noma ozokwephulwa uma isimo sivunyelwa ukuqhubeka;
- (c) sisho izinyathelo lowo muntu okumele azithathe kanye nesikhathi okumele zithathwe ngaso yilowo muntu ukulungisa leso simo; futhi
- (d) sikhumbuze lowo muntu lokhu okulandelayo:
 - (i) ukuthi umuntu angashushiswa futhi alahlwe yicala; futhi
 - (ii) uma elahlweyicala, lowo muntu uyohlawuliswa njengoba kuhlinzekiwe.

(3) Uma umuntu onikezwe isaziso ngokwesigatshana (1), ehluleka ukuthobela okushiwoyisaziso, kumele uMasipala—

(a) umise ngokushesha ukuqoshwa kwefilimu noma wenze kungabe kusaqhutshekwa;

(b) ubeke icala umnikazi wemvume noma obhekelele ukuqoshwa kwefilimu ngokwesigaba 19 salo Mthetho kaMasipala; futhi

(c) kushaqwe impahla esetshenziselwa ukuqopha ifilimu ngokulandela uMthetho Wenqubo Yokuqulwa Kwamacala Obugebengu ka 1977(uMthetho No. 51 ka 1977).

Ukukhokhiswa Izindleko

17. (1) Uma umnikazi wemvume ephula noma yikuphi okushiwo yilo Mthetho kaMasipala futhi ehluleka noma enqaba ukukuyeka lokho, noma ukuthatha izinyathelo zokulungisa leso simo, iHhovisi laseThekwini Lezamafilimu yilona eliyothatha lezo zinyathelo bese libiza izindleko zalokho kumnikazi wemvume.

(2) Izindleko okukhulunywe ngazo esigatshaneni (1) zingaphezu kwenhlawulo engakhokhiswa umninimvume.

(3) IHhovisi laseThekwini Lezamafilimu uma lithatha isinyathelo ngokwesigatshana (1) linelungelo lokuzinqumela futhi kuncika –

(a) kulelo nalelo cala lokungathotshelwa komthetho; kanye

(b) nokuthi unazo yini izinsiza ezidingekayo ukuze kulungiswe leso simo,

:Kuncike ekutheni isigatshana (1) asithwesi uMasipala ijoka lokuthi kumele usukumele leso naleso sigameko sokungathotshelwa komthetho.

Ilungelo Lokungena Nokuhlola

18.(1) Umsebenzi ogunyaziwekaMasipala, ngenhloso yokuqinisekisa ukuthotshelwa kwalo Mthetho kaMasipala, noma yingasiphi isikhathi futhi ngaphandle kokubikezela, angangena endaweni yomphakathi noma noma ezimele –

(a) lapho kuqoshwa khona ifilimu; noma

(b) uma enezinsolo ezinqala zokuthi kunefilimu eqoshwayo,

ukuze akwazi ukuhlola, buze imibuzo noma aphenye uma ebona kufanele.

Amacala

19.(1) Umuntu wenza icala uma-

(a) ephula izinhlinzeko zalo Mthetho kaMasipala;

(b) ekhansela noma eyekelela umshuwalense uze uphelelwe yisikhathi noma ehluleka ukwazisa uMasipala ukuthi lowo mushuwalense usekhona yini njengoba kudingekangokwesigaba 14 salo Mthetho kaMasipala; (c) enikeza umasipala ulwazi olungamanga;

(b) ephula noma yimiphi imibandela, izivimbelo noma okwenqatshelwe okubekwe ngokwalo Mthetho kaMasipala;

(c) ephazamisa, evimba noma ethikameza nganoma iyiphi indlela umsebenzi ogunyaziwe owenza umsebenzi wakhe ngokwalo Mthetho kaMasipala; noma

(d) ehluleka ukuthobela noma yimuphi umyalelo osemthethweni noma okuthiwa makakwenze ngokwalo Mthetho kaMasipala.

Izinhlawulo

20.(1) Noma ngubani olahlwa yicala ngaphansi kwalo Mthetho kaMasipala uyohlawuliswa imali engeqi ku-R100 000 noma agwetshwe agqunywe ejele isikhathi esingeqi eminyakeni emihlanu, noma kokubili inhlawulo nejele.

(2) Esimweni secala eliqhubekayo, kuyokwengezwa inhlawulo engeqi ku-R500.00 noma izinsuku ejele ezingeqi kweziyishumi, kulolo nalolo suku okuqhubeka ngalo icala noma kokubili inhlawulo nejele.

Ukudluliselwa kwamandla

21.(1) Kuncike kuMthethosisekelo kanye nemithetho kazwelonke neyesifundazwe esebenzayo, noma yimaphi –

(a) amandla, ngaphandle kwamandla okukhulunywe ngawo esigabeni 160(2) soMthethosisekelo;

- (b) umsebenzi; noma
- (c) amajoka,

ngokwalo Mthetho kaMasipala,okunikwe uMkhandlu noma uhlaka lwezepolitiki lukaMasipala, abasezikhundleni zepolitiki, amakhansela noma abasebenzi angadluliselwa yilolo hlaka lwezepolitiki, abasezikhundleni zezepolitiki, yikhansela, noma umsebenzi, ohlakeni noma kumsebenzi oqashwe uMasipala.

(2) Ukudluliselwa kwamandla ngokwesigatshana (1) kumele kwenziwe ngokuhambisana nohlelo lokudluliselwa kwamandlaolwemukelwanguMkhandlu ngokuhambisana nesigaba 59(1) soMthetho Wezinhlelo Zomasipala Wohulumeni Basekhaya ka 2000 (uMthetho No.32 ka 2000), kuncike kwinqubo ebekwe esigabeni 59(2) salo mthetho. (3) Noma yikuphi ukudluliselwa kwamandlaokukhulunywe ngakho kulesi sigaba kumele kuqoshwe kuRejista Yokudluliselwa Kwamandla, okumele ibe nalolu lwazi–

- (a) uhlaka noma umuntu odlulisela amandla;
- (b) okudluliselwa kuyena amandla; kanye
- (c) imibandela ehambisana nokudluliselwa kwamandla.

Ukwedluliswa kwamacala

22.(1) Umuntu omalungelo akhe aphuliwe ngesinqumo esithathwe ngumsebenzi ogunyaziwe ngokwalo Mthetho kaMasipala angadlulisa icala mayelana naleso sinqumo ngokwezinhlinzeko zokudluliswa kwamacala eziqukethwe uMthetho Wezinhlelo Zomasipala Wohulumeni Basekhaya ka 2000 (uMthetho No. 32 ka 2000) ngokubhala isaziso sokwedlulisa icala kanye nezizathu asibhekise kwimenenja kamasipala ezinsukwini ezingu-21 kusukela osukwini aziswe ngalo ngesinqumo.

(2) Uma kuyinkantolo yomthetho elahle lowo muntu ngecala futhi efuna ukudlulisa icala ngesinqumo senkantolo, kumele kulandelwe uhlelo lokudluliswa kwamacala lwasenkantolo.

Isihloko esifingqiwe nokuqala kokusebenza koMthetho kaMasipala

23.Lo Mthetho kaMasipala ubizwa ngokuthi uMthetho kaMasipala waseThekwini WezamaFilimu ka 2016 futhi uqala ukusebenza emuva kwezinyanga eziyisithupha kusukela ngosuku oyoshicilelwa ngalo noma nganoma iluphi usuku olungaphambi kwalokhooluyonqunywangokuthi kushicilelwe isaziso kwiGazethi yesiFundazwe.

ISHEDULI A

IZIKHATHI ZOKUFAKA, UKUHLOLA NOKUPHENDULAISICELO SEMVUME

Uhlobo	Ubungako	lzikhathi zokuhlola
		nokuphendula
Ifilimuencane	abalingisi nabasizi abayi -8noma	Amahora angama -24 noma
kakhulu	ngaphansi, izimoto eziyi 1 -3 awukho	ngaphansi
	umngenelelo wokuhamba kwezimoto	
	odingekayo,	
Ifilimuencane	4kuya ku-6 wezimoto kanye no-9 -15	Amahora angama -24 noma
	wabalingisi nabasizi, awukho	ngaphansi
	umngenelelo wokuhamba kwezimoto	
	odingekayo	
Ifilimuephakathi	11 - 30wezimonto kanye no-16 - 30	Amahora angama -48
	wabalingisi nabasizi,	
lfilimu enkulu	16-30 wezimoto kanye no-31 –	Amahora angama -48
	60wabalingisi nabasizi,	
lfilimu enkulu	Izimoto ezingaphezu kwama-31 kanye	Amahora angaphezu
kakhulu	nabalingisi nabasizi abangaphezu	kwangama -48
	kwama-60	

This gazette is also available free online at www.gpwonline.co.za

Printed by and obtainable from the Government Printer, Bosman Street, Private Bag X85, Pretoria, 0001. Contact Centre Tel: 012-748 6200. eMail: info.egazette@gpw.gov.za Publications: Tel: (012) 748 6053, 748 6061, 748 6065