

KwaZulu-Natal Province KwaZulu-Natal Province Isifundazwe saKwaZulu-Natali

Provincial Gazette • Provinsiale Koerant • Igazethi Yesifundazwe

(Registered at the post office as a newspaper) • (As 'n nuusblad by die poskantoor geregistreer) (Irejistiwee njengephephandaba eposihhovisi)

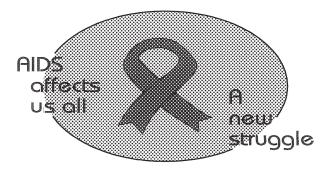
PIETERMARITZBURG

Vol. 12

1 NOVEMBER 2018 1 NOVEMBER 2018 1 KULWEZI 2018 No. 2016

PART 1 OF 4

We all have the power to prevent AIDS



Prevention is the cure

AIDS HEWUNE

0800 012 322

DEPARTMENT OF HEALTH

N.B. The Government Printing Works will not be held responsible for the quality of "Hard Copies" or "Electronic Files" submitted for publication purposes





IMPORTANT NOTICE:

THE GOVERNMENT PRINTING WORKS WILL NOT BE HELD RESPONSIBLE FOR ANY ERRORS THAT MIGHT OCCUR DUE TO THE SUBMISSION OF INCOMPLETE / INCORRECT / ILLEGIBLE COPY.

No future queries will be handled in connection with the above.

CONTENTS

| | | Gazette No. | Page No. |
|-----|--|----------------|-------------|
| | PROVINCIAL NOTICES • PROVINSIALE KENNISGEWINGS | | |
| 124 | Mineral and Petroleum Resources Development Act (28/2002): Petroleum Agency SA: Notice regarding | | |
| | consultation with interested and affected persons | 2016 | 11 |
| 43 | Road Carrier Permits: KwaZulu-Natal | 2016 | 101 |
| 44 | Road Carrier Permits: KwaZulu-Natal | 2016 | 240 |
| | MUNICIPAL NOTICES • MUNISIPALE KENNISGEWINGS | | |
| 113 | City of uMhlathuze: By-laws relating to the building aesthetics in the municipal area | 2016 | 451 |

Closing times for **ORDINARY WEEKLY**KWAZULU-NATAL PROVINCIAL GAZETTE

The closing time is **15:00** sharp on the following days:

- ➤ 28 December 2017, Thursday for the issue of Thursday 04 January 2018
- 04 January, Thursday for the issue of Thursday 11 January 2018
- ➤ 11 January, Thursday for the issue of Thursday 18 January 2018
- ➤ 18 January, Thursday for the issue of Thursday 25 January 2018
- 25 January, Thursday for the issue of Thursday 01 February 2018
- 01 February, Thursday for the issue of Thursday 08 February 2018
- ➤ 08 February, Thursday for the issue of Thursday 15 February 2018
- ➤ 15 February, Thursday for the issue of Thursday 22 February 2018
- > 22 February, Thursday for the issue of Thursday 01 March 2018
- O1 March, Thursday for the issue of Thursday 08 March 2018
- > 08 March, Thursday for the issue of Thursday 15 March 2018
- ➤ 14 March, Wednesday for the issue of Thursday 22 March 2018
- > 22 March, Thursday for the issue of Thursday 29 March 2018
- > 27 March, Tuesday for the issue of Thursday 05 April 2018
- 05 April, Thursday for the issue of Thursday 12 April 2018
- ➤ 12 April, Thursday for the issue of Thursday 19 April 2018
- ➤ 19 April, Thursday for the issue of Thursday 26 April 2018
- ➤ 24 April, Tuesday for the issue of Thursday 03 May 2018
- 03 May, Thursday for the issue of Thursday 10 May 2018
- ➤ 10 May, Thursday for the issue of Thursday 17 May 2018
- ➤ 17 May, Thursday for the issue of Thursday 24 May 2018
- > 24 May, Thursday for the issue of Thursday 31 May 2018
- > 31 May, Thursday for the issue of Thursday 07 June 2018
- > 07 June, Wednesday for the issue of Thursday 14 June 2018
- ➤ 14 June, Thursday for the issue of Thursday 21 June 2018
- > 21 June, Thursday for the issue of Thursday 28 June 2018
- ➤ 28 June ,Thursday for the issue of Thursday 05 July 2018
- ➤ 05 July ,Thursday for the issue of Thursday 12 July 2018
- ➤ 12 July, Thursday for the issue of Thursday 19 July 2018
- ➤ 19 July, Thursday, for the issue of Thursday 26 July 2018
- ➤ 26 July, Thursday for the issue of Thursday 02 August 2018
- > 02 August, Friday for the issue of Thursday 09 August 2018
- > 08 August, Wednesday for the issue of Thursday 16 August 2018
- ➤ 16 August, Thursday for the issue of Thursday 23 August 2018
- ➤ 23 August, Thursday for the issue of Thursday 30 August 2018
- > 30 August, Thursday for the issue of Thursday 06 September 2018
- ➤ 06 September, Thursday for the issue of Thursday 13 September 2018
- ➤ 13 September, Thursday for the issue of Thursday 20 September 2018
- 19 September, Wednesday for the issue of Thursday 27 September 2018
 27 September, Thursday for the issue of Thursday 04 October 2018
- ➤ 04 October, Thursday for the issue of Thursday 11 October 2018
- ➤ 11 October, Thursday for the issue of Thursday 18 October 2018
- > 18 October, Thursday for the issue of Thursday 25 October 2018
- > 25 October, Thursday for the issue of Thursday 01 November 2018
- ➤ 01 November, Thursday for the issue of Thursday 08 November 2018
- ➤ 08 November, Thursday for the issue of Thursday 15 November 2018
- ➤ 15 November, Thursday for the issue of Thursday 22 November 2018
- ➤ 22 November, Thursday for the issue of Thursday 29 November 2018
- ➤ 29 November, Thursday, for the issue of Thursday 06 December 2018
- ➤ 06 December, Thursday, for the issue of Thursday 13 December 2018
- 12 December, Wednesday for the issue of Thursday 20 December 2018
 18 December, Tuesday for the issue of Thursday 27 December 2018

LIST OF TARIFF RATES

FOR PUBLICATION OF NOTICES

COMMENCEMENT: 1 APRIL 2018

NATIONAL AND PROVINCIAL

Notice sizes for National, Provincial & Tender gazettes 1/4, 2/4, 3/4, 4/4 per page. Notices submitted will be charged at R1008.80 per full page, pro-rated based on the above categories.

| Pricing for National, Prov | incial - Variable Priced No | tices |
|-------------------------------|-----------------------------|---------------|
| Notice Type | Page Space | New Price (R) |
| Ordinary National, Provincial | 1/4 - Quarter Page | 252.20 |
| Ordinary National, Provincial | 2/4 - Half Page | 504.40 |
| Ordinary National, Provincial | 3/4 - Three Quarter Page | 756.60 |
| Ordinary National, Provincial | 4/4 - Full Page | 1008.80 |

EXTRA-ORDINARY

All Extra-ordinary National and Provincial gazette notices are non-standard notices and attract a variable price based on the number of pages submitted.

The pricing structure for National and Provincial notices which are submitted as **Extra ordinary submissions** will be charged at R3026.32 per page.

The **Government Printing Works** (**GPW**) has established rules for submitting notices in line with its electronic notice processing system, which requires the use of electronic *Adobe* Forms. Please ensure that you adhere to these guidelines when completing and submitting your notice submission.

CLOSING TIMES FOR ACCEPTANCE OF NOTICES

- 1. The Government Gazette and Government Tender Bulletin are weekly publications that are published on Fridays and the closing time for the acceptance of notices is strictly applied according to the scheduled time for each gazette.
- 2. Please refer to the Submission Notice Deadline schedule in the table below. This schedule is also published online on the Government Printing works website www.gpwonline.co.za

All re-submissions will be subject to the standard cut-off times.

All notices received after the closing time will be rejected.

| Government Gazette Type | Publication Frequency | Publication Date | Submission Deadline | Cancellations Deadline |
|--|--------------------------------------|---|-----------------------------------|--|
| National Gazette | Weekly | Friday | Friday 15h00 for next Friday | Tuesday, 15h00 - 3 working days prior to publication |
| Regulation Gazette | Weekly | Friday | Friday 15h00 for next Friday | Tuesday, 15h00 - 3 working days prior to publication |
| Petrol Price Gazette | Monthly | Tuesday before 1st Wednesday of the month | One day before publication | 1 working day prior to publication |
| Road Carrier Permits | Weekly | Friday | Thursday 15h00 for next Friday | 3 working days prior to publication |
| Unclaimed Monies (Justice, Labour or Lawyers) | January / September 2 per year | Last Friday | One week before publication | 3 working days prior to publication |
| Parliament (Acts, White Paper, Green Paper) | As required | Any day of the week | None | 3 working days prior to publication |
| Manuals | Bi- Monthly | 2nd and last Thursday of the month | One week before publication | 3 working days prior to publication |
| State of Budget (National Treasury) | Monthly | 30th or last Friday of the month | One week before publication | 3 working days prior to publication |
| Extraordinary Gazettes | As required | Any day of the week | Before 10h00 on publication date | Before 10h00 on publication date |
| Legal Gazettes A, B and C | Weekly | Friday | One week before publication | Tuesday, 15h00 - 3 working days prior to publication |
| Tender Bulletin | Weekly | Friday | Friday 15h00 for next Friday | Tuesday, 15h00 - 3 working days prior to publication |
| Gauteng | Weekly | Wednesday | Two weeks before publication | 3 days after submission deadline |
| Eastern Cape | Weekly | Monday | One week before publication | 3 working days prior to publication |
| Northern Cape | Weekly | Monday | One week before publication | 3 working days prior to publication |
| North West | Weekly | Tuesday | One week before publication | 3 working days prior to publication |
| KwaZulu-Natal | Weekly | Thursday | One week before publication | 3 working days prior to publication |
| Limpopo | Weekly | Friday | One week before publication | 3 working days prior to publication |
| Mpumalanga | Weekly | Friday | One week before publication | 3 working days prior to publication |

| Government Gazette Type | Publication Frequency | Publication Date | Submission Deadline | Cancellations Deadline |
|---|--------------------------|--|------------------------------|---|
| Gauteng Liquor License Gazette | Monthly | Wednesday before the First Friday of the month | Two weeks before publication | 3 working days after submission deadline |
| Northern Cape Liquor License Gazette | Monthly | First Friday of the month | Two weeks before publication | 3 working days after submission deadline |
| National Liquor License Gazette | Monthly | First Friday of the month | Two weeks before publication | 3 working days after submission deadline |
| Mpumalanga Liquor License Gazette | Bi-Monthly | Second & Fourth Friday | One week before publication | 3 working days prior to publication |

EXTRAORDINARY GAZETTES

3. Extraordinary Gazettes can have only one publication date. If multiple publications of an Extraordinary Gazette are required, a separate Z95/Z95Prov Adobe Forms for each publication date must be submitted.

Notice Submission Process

- 4. Download the latest *Adobe* form, for the relevant notice to be placed, from the **Government Printing Works** website <u>www.gpwonline.co.za</u>.
- 5. The *Adobe* form needs to be completed electronically using *Adobe Acrobat / Acrobat Reader*. Only electronically completed *Adobe* forms will be accepted. No printed, handwritten and/or scanned *Adobe* forms will be accepted.
- 6. The completed electronic *Adobe* form has to be submitted via email to submit.egazette@gpw.gov.za. The form needs to be submitted in its original electronic *Adobe* format to enable the system to extract the completed information from the form for placement in the publication.
- 7. Every notice submitted **must** be accompanied by an official **GPW** quotation. This must be obtained from the *eGazette* Contact Centre.
- 8. Each notice submission should be sent as a single email. The email **must** contain **all documentation relating to a particular notice submission**.
 - 8.1. Each of the following documents must be attached to the email as a separate attachment:
 - 8.1.1. An electronically completed *Adobe* form, specific to the type of notice that is to be placed.
 - 8.1.1.1. For National *Government Gazette* or *Provincial Gazette* notices, the notices must be accompanied by an electronic Z95 or Z95Prov *Adobe* form
 - 8.1.1.2. The notice content (body copy) **MUST** be a separate attachment.
 - 8.1.2. A copy of the official **Government Printing Works** quotation you received for your notice. (*Please see Quotation section below for further details*)
 - 8.1.3. A valid and legible Proof of Payment / Purchase Order: **Government Printing Works** account customer must include a copy of their Purchase Order. **Non-Government Printing Works** account customer needs to submit the proof of payment for the notice
 - 8.1.4. Where separate notice content is applicable (Z95, Z95 Prov and TForm 3, it should **also** be attached as a separate attachment. (*Please see the Copy Section below, for the specifications*).
 - 8.1.5. Any additional notice information if applicable.

- 9. The electronic *Adobe* form will be taken as the primary source for the notice information to be published. Instructions that are on the email body or covering letter that contradicts the notice form content will not be considered. The information submitted on the electronic *Adobe* form will be published as-is.
- To avoid duplicated publication of the same notice and double billing, Please submit your notice ONLY ONCE.
- 11. Notices brought to **GPW** by "walk-in" customers on electronic media can only be submitted in *Adobe* electronic form format. All "walk-in" customers with notices that are not on electronic *Adobe* forms will be routed to the Contact Centre where they will be assisted to complete the forms in the required format.
- 12. Should a customer submit a bulk submission of hard copy notices delivered by a messenger on behalf of any organisation e.g. newspaper publisher, the messenger will be referred back to the sender as the submission does not adhere to the submission rules.

QUOTATIONS

- 13. Quotations are valid until the next tariff change.
 - 13.1. Take note: GPW's annual tariff increase takes place on 1 April therefore any quotations issued, accepted and submitted for publication up to 31 March will keep the old tariff. For notices to be published from 1 April, a quotation must be obtained from GPW with the new tariffs. Where a tariff increase is implemented during the year, GPW endeavours to provide customers with 30 days' notice of such changes.
- 14. Each quotation has a unique number.
- 15. Form Content notices must be emailed to the eGazette Contact Centre for a quotation.
 - 15.1. The *Adobe* form supplied is uploaded by the Contact Centre Agent and the system automatically calculates the cost of your notice based on the layout/format of the content supplied.
 - 15.2. It is critical that these *Adobe* Forms are completed correctly and adhere to the guidelines as stipulated by **GPW**.

16. APPLICABLE ONLY TO GPW ACCOUNT HOLDERS:

- 16.1. GPW Account Customers must provide a valid GPW account number to obtain a quotation.
- 16.2. Accounts for GPW account customers must be active with sufficient credit to transact with GPW to submit notices.
 - 16.2.1. If you are unsure about or need to resolve the status of your account, please contact the GPW Finance Department prior to submitting your notices. (If the account status is not resolved prior to submission of your notice, the notice will be failed during the process).

17. APPLICABLE ONLY TO CASH CUSTOMERS:

- 17.1. Cash customers doing **bulk payments** must use a **single email address** in order to use the **same proof of payment** for submitting multiple notices.
- 18. The responsibility lies with you, the customer, to ensure that the payment made for your notice(s) to be published is sufficient to cover the cost of the notice(s).
- 19. Each quotation will be associated with one proof of payment / purchase order / cash receipt.
 - 19.1. This means that the quotation number can only be used once to make a payment.

COPY (SEPARATE NOTICE CONTENT DOCUMENT)

- 20. Where the copy is part of a separate attachment document for Z95, Z95Prov and TForm03
 - 20.1. Copy of notices must be supplied in a separate document and may not constitute part of any covering letter, purchase order, proof of payment or other attached documents.

The content document should contain only one notice. (You may include the different translations of the same notice in the same document).

20.2. The notice should be set on an A4 page, with margins and fonts set as follows:

Page size = A4 Portrait with page margins: Top = 40mm, LH/RH = 16mm, Bottom = 40mm; Use font size: Arial or Helvetica 10pt with 11pt line spacing;

Page size = A4 Landscape with page margins: Top = 16mm, LH/RH = 40mm, Bottom = 16mm; Use font size: Arial or Helvetica 10pt with 11pt line spacing;

CANCELLATIONS

- 21. Cancellation of notice submissions are accepted by GPW according to the deadlines stated in the table above in point 2. Non-compliance to these deadlines will result in your request being failed. Please pay special attention to the different deadlines for each gazette. Please note that any notices cancelled after the cancellation deadline will be published and charged at full cost.
- 22. Requests for cancellation must be sent by the original sender of the notice and must accompanied by the relevant notice reference number (N-) in the email body.

AMENDMENTS TO NOTICES

23. With effect from 01 October 2015, **GPW** will not longer accept amendments to notices. The cancellation process will need to be followed according to the deadline and a new notice submitted thereafter for the next available publication date.

REJECTIONS

- 24. All notices not meeting the submission rules will be rejected to the customer to be corrected and resubmitted. Assistance will be available through the Contact Centre should help be required when completing the forms. (012-748 6200 or email info.egazette@gpw.gov.za). Reasons for rejections include the following:
 - 24.1. Incorrectly completed forms and notices submitted in the wrong format, will be rejected.
 - 24.2. Any notice submissions not on the correct Adobe electronic form, will be rejected.
 - 24.3. Any notice submissions not accompanied by the proof of payment / purchase order will be rejected and the notice will not be processed.
 - 24.4. Any submissions or re-submissions that miss the submission cut-off times will be rejected to the customer. The Notice needs to be re-submitted with a new publication date.

APPROVAL OF NOTICES

- 25. Any notices other than legal notices are subject to the approval of the Government Printer, who may refuse acceptance or further publication of any notice.
- 26. No amendments will be accepted in respect to separate notice content that was sent with a Z95 or Z95Prov notice submissions. The copy of notice in layout format (previously known as proof-out) is only provided where requested, for Advertiser to see the notice in final Gazette layout. Should they find that the information submitted was incorrect, they should request for a notice cancellation and resubmit the corrected notice, subject to standard submission deadlines. The cancellation is also subject to the stages in the publishing process, i.e. If cancellation is received when production (printing process) has commenced, then the notice cannot be cancelled.

GOVERNMENT PRINTER INDEMNIFIED AGAINST LIABILITY

- 27. The Government Printer will assume no liability in respect of—
 - 27.1. any delay in the publication of a notice or publication of such notice on any date other than that stipulated by the advertiser;
 - 27.2. erroneous classification of a notice, or the placement of such notice in any section or under any heading other than the section or heading stipulated by the advertiser;
 - 27.3. any editing, revision, omission, typographical errors or errors resulting from faint or indistinct copy.

LIABILITY OF ADVERTISER

28. Advertisers will be held liable for any compensation and costs arising from any action which may be instituted against the Government Printer in consequence of the publication of any notice.

CUSTOMER INQUIRIES

Many of our customers request immediate feedback/confirmation of notice placement in the gazette from our Contact Centre once they have submitted their notice – While **GPW** deems it one of their highest priorities and responsibilities to provide customers with this requested feedback and the best service at all times, we are only able to do so once we have started processing your notice submission.

GPW has a 2-working day turnaround time for processing notices received according to the business rules and deadline submissions.

Please keep this in mind when making inquiries about your notice submission at the Contact Centre.

- 29. Requests for information, quotations and inquiries must be sent to the Contact Centre ONLY.
- Requests for Quotations (RFQs) should be received by the Contact Centre at least 2 working days before the submission deadline for that specific publication.

PAYMENT OF COST

- 31. The Request for Quotation for placement of the notice should be sent to the Gazette Contact Centre as indicated above, prior to submission of notice for advertising.
- 32. Payment should then be made, or Purchase Order prepared based on the received quotation, prior to the submission of the notice for advertising as these documents i.e. proof of payment or Purchase order will be required as part of the notice submission, as indicated earlier.
- 33. Every proof of payment must have a valid **GPW** quotation number as a reference on the proof of payment document.
- 34. Where there is any doubt about the cost of publication of a notice, and in the case of copy, an enquiry, accompanied by the relevant copy, should be addressed to the Gazette Contact Centre, **Government Printing Works**, Private Bag X85, Pretoria, 0001 email: info.egazette@gpw.gov.za before publication.
- 35. Overpayment resulting from miscalculation on the part of the advertiser of the cost of publication of a notice will not be refunded, unless the advertiser furnishes adequate reasons why such miscalculation occurred. In the event of underpayments, the difference will be recovered from the advertiser, and future notice(s) will not be published until such time as the full cost of such publication has been duly paid in cash or electronic funds transfer into the **Government Printing Works** banking account.
- 36. In the event of a notice being cancelled, a refund will be made only if no cost regarding the placing of the notice has been incurred by the **Government Printing Works**.
- 37. The **Government Printing Works** reserves the right to levy an additional charge in cases where notices, the cost of which has been calculated in accordance with the List of Fixed Tariff Rates, are subsequently found to be excessively lengthy or to contain overmuch or complicated tabulation.

Proof of publication

- 38. Copies of any of the *Government Gazette* or *Provincial Gazette* can be downloaded from the **Government Printing Works** website www.gpwonline.co.za free of charge, should a proof of publication be required.
- 39. Printed copies may be ordered from the Publications department at the ruling price. The **Government Printing Works** will assume no liability for any failure to post or for any delay in despatching of such *Government Gazette*(s)

GOVERNMENT PRINTING WORKS CONTACT INFORMATION

Physical Address:Postal Address:GPW Banking Details:Government Printing WorksPrivate Bag X85Bank: ABSA Bosman Street149 Bosman StreetPretoriaAccount No.: 405 7114 016Pretoria0001Branch Code: 632-005

For Gazette and Notice submissions: Gazette Submissions: E-mail: submit.egazette@gpw.gov.za
For queries and quotations, contact: Gazette Contact Centre: E-mail: info.egazette@gpw.gov.za

Tel: 012-748 6200

Contact person for subscribers: Mrs M. Toka: E-mail: subscriptions@gpw.gov.za

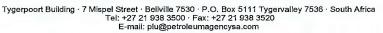
Tel: 012-748-6066 / 6060 / 6058

Fax: 012-323-9574

Provincial Notices • Provinsiale Kennisgewings

PROVINCIAL NOTICE 124 OF 2018

Petroleum Agency SA



Registration No. 1999/015715/30



MOTICE REGARDING CONSULTATION WITH INTERESTED AND AFFECTED PERSONS IN TERMS OF SECTION 10 READ WITH REGULATION 3 OF THE MINERAL AND PETROLEUM RESOURCES DEVELOPMENT ACT, 2002 (ACT NO. 28 OF 2002)

File Ref No: 12/3/346ER

Notice is hereby given in terms of Section 10 (1) of the Mineral and Petroleum Resources Development Act, 2002 (Act No.28 of 2002) that I, Lindiwe Mekwe, Acting Chief Executive Officer of Petroleum Agency SA, have on the **15**th of October 2018 accepted an application for an Exploration Right for **Petroleum** submitted by Rhino Oil and Gas Exploration South Africa (Pty) Ltd.

| Date of receipt of application: | 28 September 2018 |
|---|---|
| Sketch Plan and co-ordinates depicting the application area, and a list of farms are attached as: | Annexure A1, A2 and A3 |
| Contact Details of the Applicant | Mr Louis Phillip Steyn Rhino Oil & Gas Exploration South Africa (Pty) Ltd 3rd Floor Icon Building Corner Long Street and Foreshore Cape Town 8001 E- Mail: psteyn@rhinorecourcesltd.com Contact: 021 412 1577 |
| Contact Details of the Agency | Chief Executive Officer P.O Box 5111 Tygervalley 7536 Tel: 021 938 3500 Fax: 021 938 3520 Email: plu@petroleumagencysa.com |

Any person wishing to submit comments on the above application should, in accordance with Section 10 (1) (b) of the above Act, do so in writing within 30 days from date of publication, for the attention of the Chief Executive Officer at the address indicated above.

Dated in Cape Town on the 15th of October 2018

L MEKWE

ACTING CHIEF EXECUTIVE OFFICER

Directors: MP Fusi (Chairperson

B Luthuli R Nkambule L Nengovhela L Mekwe (A

Company Secretary: E Hendricks

Subsidiary of CEF SOC Ltd.

South African Agency for Promotion of Petroleum Exploration and Exploitation SOC Ltd.

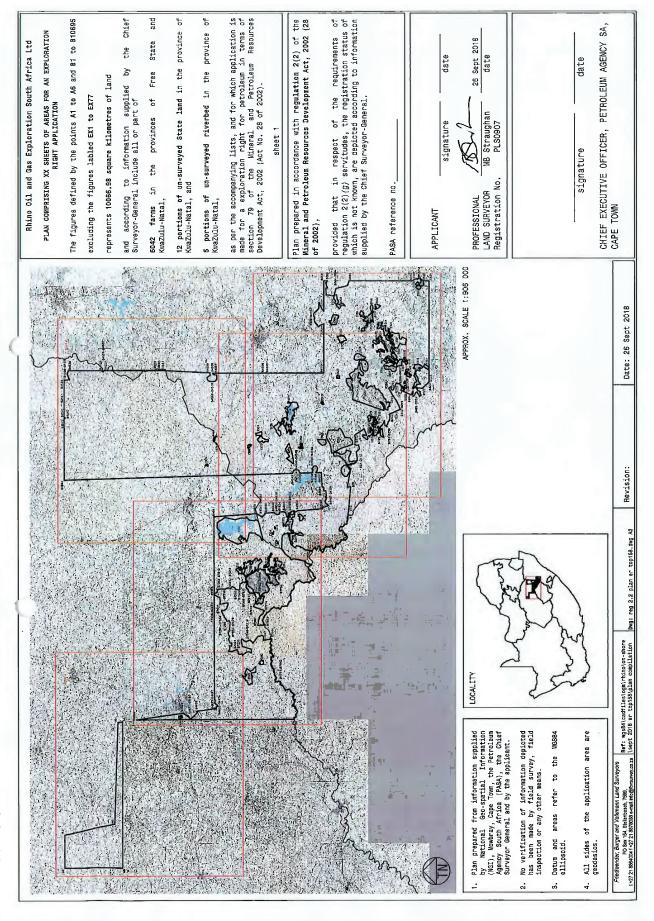
PROMOTION OF PETROLEUM EXPLORATION
AND EXPLOITATION (SOC) LTD
REGISTRATION No: 1999/015715/30

15 OCT 2018
Print Name: Michelle

Signature:

Application:caseived in terms of the Mineral & Petroleum
Resources Development Act, 2002 (Act 28 of 2002)





| A2 |
|--------------|
| Ξ |
| Ξ. |
| \Box |
| \mathbf{E} |
| Z |
| Z |
| ¥ |

| Rhino Oil and Gas Exploration South Africa Ltd | PLAN COMPRISING XX SHEETS OF AREAS FOR AN EXPLORATION RIGHT APPLICATION | The figures defined by the points A1 to A6 and B1 to B10695 | excluding the figures labled EX: to EX77 | represents 10066.98 square kilometres of land | and according to information supplied by the Chief Surveyor-General include all or part of | 6042 farms in the provinces of Free State and KwaZulu-Natal, | 12 portions of un-surveyed State land in the province of KwaZulu-Natal, and | 5 portions of un-surveyed riverbed in the province of KwaZulu-Natal, | as per the accompanying lists, and for which application is made for a exploration right for percoleum in terms of section 79 of the Mineral and Petroleum Resources Development Act, 2002 (Act Mo. 28 of 2002). | sheet 23 | Plan prepared in accordance with regulation 2(2) of the Mineral and Petroleum Resources Development Act, 2002 (28 of 2002), | provided that in respect of the requirements of regulation 2(2)(g) servitudes, the registration status of which is not known, are depicted according to information supplied by the Chief Surveyor-General. | PASA reference no | APPLICANT Signature date | PROFESSIONAL AS STRENGHAN AB STRENGHAN date | Hegistratio⊓ No. PLSO907 | Signature date | CAPE TOWN |
|--|--|---|--|---|---|---|--|--|---|---|--|---|--|--|--|--|----------------|--|
| | 10/3/3/6 | 040/0/21 | | | | Point Latends Langiands Point Latends | 100 | MACO 25'9/OLATI'S 20'018-7071" MACO 21'4/OLATI'S 20'018-7071" MACO 21'4/OLATI'S 20'018-7071" MACO 21'4/OLATI'S 21'4/O | 100 100 | PARMY B661 28-90-15-227-47 78-75-58-5822-77 B673 28-90-80-259-75 28-90-26-26-76 P661 28-90-15-227-75 28-75-28-2822-77 B673 28-90-80-259-75 28-25-20-28-75 P662 28-90-15-28-75 28-90-28-28-75 28-90-28-28-75 28-25-20-28-75 P663 28-90-16-28-75 28-90-28-28-75 28-90-28-75 28-90-28-75 P664 28-90-18-28-75 28-90-28-28-75 28-90-28-75 28-90-28-75 P665 28-90-18-28-75 28-90-28-28-75 28-90-28-75 28-90-28-75 P666 28-90-18-28-75 28-90-28-28-75 28-90-28-75 28-90-28-75 P667 28-90-18-28-75 28-90-28-28-75 28-90-28-75 28-90-28-75 P668 28-90-18-28-75 28-90-28-75 28-90-28-75 28-90-28-75 P669 28-90-18-28-75 28-90-28-75 28-90-28-75 28-90-28-75 P669 28-90-18-28-75 28-90-28-75 28-90-28-75 28-90-28-75 P669 28-90-18-28-75 28-90-28-75 28-90-28-75 28-90-28-75 <tr< td=""><td> 100 100</td><td> 10</td><td>26-0713-5089'S 3973-53-385-FE 28-0913-3667'S 2013-53-53-53-53-53-53-53-53-53-53-53-53-53</td><td> The control of the</td><td>M642 B643 M645 M645 B646 B647</td><td> March Marc</td><td></td><td>Bavision.</td></tr<> | 100 | 10 | 26-0713-5089'S 3973-53-385-FE 28-0913-3667'S 2013-53-53-53-53-53-53-53-53-53-53-53-53-53 | The control of the | M642 B643 M645 M645 B646 B647 | March Marc | | Bavision. |
| | tai Lateripara Diet | | | | | 1975/49,73 2675/48,73 2675/46,24 | 100.2155117 2739246097 M70 27407513127 2719126467 M70 27407513127 27407513127 27407513127 27407513127 27407513127 27407513127 274075131 274075131 2 | 2002, 2003 2003, 2004, | W. M. W. W. W. W. W. W. | W02.0.26507 27.00.10.10.70.7 27.00.10.275 27.00.20.10.7 855 37.10.95.80.7 W02.0.265 27.00.20.20.7 27.00.20.20.7 27.00.20.20.7 27.00.20.20.7 27.00.20.20.7 W02.0.265 27.00.20.20.7 27.00.20.20.7 27.20.20.20.7 27.20.20.20.7 | TO THE CONTROL OF THE STATE OF THE CONTROL OF THE STATE OF THE CONTROL OF THE CON | PRINTED BY THE STREET, AND THE STREET, STREET, STREET, SON TITLES STREET, STREET, SON TREET, SON | 0. STWINDLYN SPRINGLAND MADERATOR MADERATOR SPRINGLAND MADERATOR MADERATOR | PRINCE P | UNITATION TO SUCCESSION OF A THROUGH STORY AND THE UNITARY OF A THROUGH STORY OF A THROUG | D. STERALLY PROFINER M. D. STERALLY PROFILER ST. D. STERALLY STERAL STERAL ST. D. STERAL STERA STERAL STERA STERAL ST | | Finediserder, Burger and Volcimann Land Survayors Ref1 was541 andfiles logil.nhinol.on-shore PD Sear 354, Salehoopa, 7799. |

| Rhino Oil and Gas Exploration South Africa Ltd | PLAN COMPRISING XX SHEFTS OF AREAS FOR AN EXPLORATION RIGHT APPLICATION | The figures defined by the points A1 to A6 and B1 to B10695 | excluding the figures labled EX1 to EX77 | represents 10056.98 square Kilometres of land | and according to information supplied by the Chief Surveyor-General include all or part of | 6042 farms in the provinces of Free State and KwaZulu-Natal, | 12 portions of un-surveyed State land in the province of KwaZulu-Natal, and | 5 portions of un-surveyed riverbed in the province of KwaZulu-Natal, | as per the accompanying lists, and for which application is made for a exploration right for petroleum in terms of section 79 of the Mineral and Petroleum Resources Development Act, 2002 (Act No. 28 of 2002). | sheet 24 | Plan prepared in accordance with regulation 2(2) of the Mineral and Petroleum Resources Development Act, 2002 (28 of 2002), | provided that in respect of the requirements of regulation 2(2)(g) servitudes, the registration status of which is not known, are depicted according to information supplied by the Chief Surveyor-General. | PASA reference no. | APPLICANT signature date | PROFESSIONAL AND SURVEYOR MB Straughan date Registration No Pl 50907 | . 11 | signature date | CHIEF EXECUTIVE OFFICER, PETROLEUM AGENCY SA, |
|--|---|---|--|---|--|--|---|--|--|--|--|--|--|---|--|--|----------------|---|
| | | | | | | Autor Lathout Lathout Longitude August 2012 12 12 12 12 12 12 12 12 12 12 12 12 1 | | 81023 81024 81025 | 8077 24/24/24/51 24/24/24/51 24/24/24/51 24/24/24/51 24/24/24/51 24/24/24/51 24/24/24/51 24/24/24/51 24/24/24/51 24/24/24/24/51 24/24/24/24/24/24/24/24/24/24/24/24/24/2 | 2 2 2 | 등 등 등 등 등 등 | 1004 10105-1017 1017-1017-1017-1017-1017-1017-1017 | | 1000 20 20 20 20 20 20 20 20 20 20 20 20 | 1804 | BOYT 25 PF 55 SAFE BOYT 25 PF 55 SAF | | |
| | 0.0000 | 12/3/340 | | | | Point Longing Longin | 656,5314 E | 1963 28'46'42'6895'5 1964 28'46'42.6397'5 1965 28'46'42.5469'5 1966 26'48'42.5320'5 | 9967 28*462,4432 9668 28*4642,2652 9970 28*4642,1873 9971 28*4642,1473 1973 28*4842,2443 | 18 - 17-14-17-17-18-18-18-18-18-18-18-18-18-18-18-18-18- | 9977 26'46'41,649 9978 26'46'41,552 9990 26'46'1,341, 9981 28'46'1,341, 9982 28'48'41,238 | 10.000 10. | 44435971 8993 24 4444021875 25 45 4443771 5486077 8993 24 4444021875 25 45 45 45 47 47 47 47 47 47 47 47 47 47 47 47 47 | 12/07/97/5/2 13/10/10/10/10/10/10/10/10/10/10/10/10/10/ | | 100 | | |
| | 431 - 44 - 54 - 5 | Co-ordinate List | | | | Print Line | 26'46'48.3422'3 26'46'48.2797'3 26'46'48.0797'3 26'46'47.369'3 | 287.487.7026"5 287.487.5285"5 287.487.73304"5 | 25'44'47,109'7' 25'48'46,3825'7 25'48'46,108'7' 25'48'46,108'7' 25'48'46,108'7' 23'48'46,108'7' 23'48'46,108'7' 23'48'46,108'7 | | PRINCESSOR STATEMENT PRINCESSOR PRIN | 1900 NEWFOLKEN, STOCKSTOFF, BEG. SECTION OF CONTROL SECTION OF CONTROL SECTION OF CONTROL | PATE PATESTACE PATESTACE PATESTACE PATESTACE PATESTACE PATESTACE PATESTACE PATESTACE PATESTACE PATESTACE PATESTACE PATESTACE PATESTACE PATESTACE PATESTACE PATESTACE PATESTACE PATESTACE PATESTACE PATESTACE PATESTACE PATESTACE PATESTACE PATESTACE PATESTACE PATESTACE PATESTACE PATESTACE PATESTACE PATESTACE PATESTACE PATESTACE PATESTACE PATESTACE PATESTACE PATESTACE PATESTACE PATESTACE PATESTACE PATESTACE PATESTACE PATESTACE PATESTACE PATESTACE PATESTACE PATESTACE PATESTACE | ###################################### | | ZF4F43.563'S ZF4F43.4667'S ZF4F43.5417'S ZF4F43.3622'S | | Finishender, Burner and Volkmann Land Sintewore |

| Rhino Oil and Gas Exploration South Africa Ltd | PLAN COMPRISING XX SHEETS OF AREAS FOR AN EXPLORATION RIGHT APPLICATION | The figures defined by the points A1 to A6 and B1 to B10895 | excluding the figures labled EX1 to EX77 | represents 10066.98 square kilometres of land | and according to information supplied by the Chief Surveyor-General include all or part of | Solution in the provinces of Free State and KwaZulu-Natal, | 12 portions of un-surveyed State land in the province of KwaZulu-Natal, and KwaZulu-Natal, and | 15 portions of un-surveyed riverbed in the province of KwaZulu-Natal, | as per the accompanying lists, and for which application is made for a exploration right for petroleum in terms of stars section 79 of the Mineral and Petroleum Resources bevelopment Act, 2002 (Act No. 28 of 2002). | Sheet 25 | Plan prepared in accordance with regulation 2(2) of the Mineral and Petroleum Resources Development Act, 2002 (28 Accordance 2002), | provided that in respect of the requirements of regulation 2(2)(g) servitudes, the registration status of which is not known, are depicted according to information search supplied by the Chief Surveyor-General. | ASSA reference no | APPLICANT Signature date | PROFESSIONAL ABOVEYOR WB Straughan date Registration No. PLS0907 | 3.000 N | signature date | CHIEF EXECUTIVE OFFICER, PETROLEUM AGENCY SA, |
|--|---|---|--|---|--|---|--|---|--|----------|--|---|--|--------------------------|--|--|----------------|--|
| | 12/3/346 | | | | Poer Luthick Longlands Foot Luthice Longlands Foot Luthings Tools Foot Luthings Foot | 1826 TEATROOFT STOLEN THE THE THE THEORY STOLEN THE THEORY THROWS THE THROUGH THE THROUGH THE THROUGH | 1815 SERVICATO, SYSTELEGY, BILD SERVICATION STATEMENT BITS SERVICED SYSTEMATICS STATEMENT STATEMENT SYSTEMATICS SERVICED SYSTEMATICS STATEMENT STATEMENT STATEMENT STATEMENT SYSTEMATICS SERVICED SYSTEMATICS STATEMENT STATEMENT SYSTEMATICS STATEMENT SATEMENT SYSTEMATICS STATEMENT SYSTEMATICS STATEMENT SATEMENT SATEMENT SYSTEMATICS STATEMENT SYSTEMATICS STATEMENT SATEMENT SATEMENT SATEMENT SATEMENT SATEMENT SATEMENT SATEMENT SATEMENT SATEM | 133.4 28 441.1235.5 29.55.94.796.1 133.4 28.44.1235.5 29.55.94.475°C 133.5 28.48.12.235.7 29.55.94.8286°C 133.7 28.48.12.235.5 29.55.94.8286°C | 1950 PAYLOGORY 2012-220-77 1312 PAYLOGORY 1959 PAYLOGORY 1350 PAYLOGORY 1350-75-75-75 1350-75-75 1350-75-75-75 1350-75-75 1350-75-75-75 1350-75- | 133 | 1137 2F-4711.12575 2755.577.047 1339 2F-4711.13575 2755.55.0475 1340 2F-471.13575 2755.55.0475 1341 2F-471.13575 2755.55.0475 1341 3F-471.07575 2755.56.0575 1341 3F-471.07577 2755.56.0575 1341 3F-471.07577 2755.050747 | 100 100 | 11551 2F-40'18 0644"5 25'55'8.55'6.56'C'E 11552 2F-40'18.01.27"5 2F'55'70.7114"E 11543 2F'46'17.50'15"5 2F'55'77.7151"E 11554 2F'46'17.50'15"5 2F'55'77.7551"E 11555 2F'46'17.50'15"5 2F'55'77.5551"E | | 1544 154417,75395 2979,842917 155 254417,75395 2979,9826517 155 254417,75395 2979,9826517 154 754417,73115 2979,982617 154 754417,73115 2979,982617 155 254417,7027 2979,982617 155 254417,7027 2979,982617 155 254417,7027 2979,982617 | NOTE OF WELLINGS STREET, BLITS AND ACCOUNTS LANGUAGE LINES AND ACCOUNTS THE STREET, BLITS AND ACCOUNTS AND AC | | er tep158.0mg Ag Revision: Date: 26 Sept 2018 |
| | Co-ordinate List | | | | Permi Latitude Language Fem Lambde Language Fem Language Company | | | 1000 1000 | UNION SECURITY S | 0.095 | 1500 Western Street 1500 | Fig. 2 Sept2.2225 Sept. Sept. | ELLI REPUBLITYS MENORMEN BITTA REPUBLISTA SENONSAMEN DIZIN REPUBLISTA SENONSAMEN DIZIN REPUBLISTA SENONSAMEN BITTA SENONSAMEN BE | | | | | Finadiennier, Burger and Volkmann Land Surveyors Ref + upsakleadfilskloper(rhizolon-shore 1972 to 1978 1985 to 1972 to 1978 to 1973 to 1978 to 1973 to 1978 to 1 |

| Rhino Oil and Gas Exploration South Africa Ltd | PLAN COMPRISING XX SHEETS OF AREAS FOR AN EXPLORATION RIGHT APPLICATION | The figures defined by the points A1 to A5 and B1 to B10695 | excluding the figures labled EX1 to EX77 | represents 10066.98 square Kilometres of land | and according to information supplied by the Chief Surveyor-General include all or part of | 6042 farms in the provinces of Free State and KwaZulu-Natal, | 12 portions of un-surveyed State land in the province of KwaZulu-Netal, and | 5 portions of un-surveyed riverbed in the province of KwaZulu-Natal, | as per the accompanying lists, and for which application is made for a exploration right for petroleum in terms of section 79 of the Mineral and Petroleum Resources Devalopment Act, 2002 (Act No. 28 of 2002). | sheet 26 | Plan prepared in accordance with regulation 2(2) of the Mineral and Petroleum Resources Development Act, 2002 (28 of 2002), | provided that in respect of the requirements of regulation 2(2)(g) servitudes, the registration status of which is not known, are depicted according to information supplied by the Chief Surveyor-General. | PASA reference no. | APPLICANT Signature date | PROFESSIONAL MB Straughan date Registration No. PLS0907 | | signature date | CHIEF EXECUTIVE OFFICER, PETROLEUM AGENCY SA, | VAI' L LONIN |
|--|--|---|--|---|---|--|---|--|--|---|--|--|--|--|---|---|----------------|---|---|
| | | 12/3/346 | | | | 1 1 1 1 1 1 1 1 1 1 | | 10 NEW CASSAL SENSE AND THE ACCOUNTS AND | N. REVERGENT, SETTINGS. 10. REVERENCE SETTINGS. 10. REVER | ## 1940A.1747 20520.000.00 | S. MARCHANIN STREAM STRE | 10. Secretaris 1999;15:1011 (10.0) Secretaristic 10.0 Secretaristic 10 | 11. SERVICE AND SERVICE BLYD. SERVICE RESIDENCE RESIDENC | L. HARRIGAGOS STREAMENT LITTY LANGUAGES STREAMENT STREAMENT STREAMEN STREAM | 10 20-00-00-00-00-00-00-00-00-00-00-00-00-0 | 11. SECRETARIST STATEMENT | | | lon: Date: 26 Sept 2018 |
| | : | Co-ordinate List | | | | Rade Point Lathbod Lamptade Point Lathbod Lamptade Point Lathbod Lamptade Point 1.55.Story II 15.55 20.00 20.0 | 100 100 | | March Marc | 81632 28748'03.5455'3 29'3 81634 28748'03.9884'3 29'3 81634 28748'04.0054'3 29'3 | NATIC 1875 | March 1945 WAR PRODUCED MARCH WARRINGTON MARCH M | MARNEY 1995 AFTER-MARCH 1995 PROCESSION'S INSTITUTION | 2005 1995 | | | | | Stogmirthinoion-shore by 2.2 plan er tep158 dwg A3 Revision: |
| | | | | | | Poin Latinude LongTode Point Lutinude Laterille B1452, Servitational's Postsetigation (Russ) Servitational's 2015956, France Russia 2015 Russia Russi | 1847 Trefficacy December 1847 Trefficacy December 1847 Trefficacy December 1848 Trefficacy December 1848 Trefficacy December 1849 Trefficacy December December | 1444. 2014/10.2017 201550-0377 61501 2014/201417 201550, 15144 6154 201550, 201450, 201550, 20 | 1440 1740 | 8145. 24 44 4745, 100 12 24 25 15 27 24 47 25 25 27 27 27 27 27 27 27 27 27 27 27 27 27 | 1465 200 | 1440 7440 7450 | BATO 2009-2012 2009-2015 BESS BETSSAND BESS | MASS PRINCENTES TOWNS OFFICE STATEMENT STATEME | 100 100 | THE TREATMENT STORY THE TREATMENT OF THE TREATMENT DRAW THE TREATMENT | | | Friedlaender, Burger and Volkmann Land Surveyons Ref: wps84\cadfilas\ogn\nhin0\on\shore PO Bor Ms. Subercoach 780 1-27.2 i Belouk in 27.2 grantes e-mai incolousureyons 1-27.2 i Belouk in 27.2 grantes e-mai incolousureyons |

| Rhino Oil and Gas Exploration South Africa Ltd | PLAN COMPRISING XX SHEETS OF AREAS FOR AN EXPLORATION RIGHT APPLICATION | The figures defined by the points A1 to A6 and B1 to B10B85 | excluding the figures labled EX1 to EX77 | represents 10056.98 square kilometres of Land | and according to information supplied by the Chief Surveyor-General include all or part of | 6042 farms in the provinces of Free State and KwaZulu-Matal, | 12 portions of un-surveyed State land in the province of Negligible Negligible Negligible Negligible 10 (1992) | 1865 - S portions of un-surveyed riverbed in the province of 1865 - Na2ulu-Natal, Market Natal, | as per the accompanying lists, and for which application is accompanying lists, and for which application is section 79 of the Wineral and Petroleum in terms of section 79 of the Wineral and Petroleum Resources Taxans. | BYSILLERY SYSTEMATICS SYSTEMATICS | Plan prepared in accordance with regulation 2(2) of the property Mineral and Petroleum Resources Development Act, 2002 (28 723300) | provided that in respect of the requirements of 2000m. provided that in respect of the requirements of 2000m. regulation 2(2)(g) servitudes, the registration status of 2000m. which is not Known, are depicted according to information 3000m. Service supplied by the Chief Surveyor-General. | ALENGYT FASA reference no. | APPLICANT Signature date | PROFESSIONAL 26 Sept 2018 AND SURVEYOR NB Straughan date | 2577 2577 2017 2017 2018 | signature date | CHIEF EXECUTIVE OFFICER, PETROLEUM AGENCY SA, |
|--|--|---|--|---|--|--|--|---|---|--|--|---|---|---|--|---|----------------|--|
| | 12/3/3A6 | 0+000 | | | | Point Lambade Longlade Point Point BADDS 22°-C758,9867°2 22°-25.2369°7 82095 BADDS 24°-C758,5867°3 22°-25.2369°7 82096 BADDS 24°-C758,5867°3 22°-45.23600°7 82096 BADDS 24°-45°-45°4 22°-45°-405°7 82096 | 1000 24-794.0095 25-74-72115 2009 24-79-20-20-20-20-20-20-20-20-20-20-20-20-20- | HDGA 22*4754.4865'S 29'5424.4960'E H2043 22*4754.4865'S 29'54724.4589'E H2044 22*4754.3956'S 29'54754.3010'E H2045 22*4754.2961'S 29'54754.3843'E | QUO. 24 TO ALLO ALLO ALLO ALLO ALLO ALLO ALLO A | 2053 28-47-57-531775 28-47-23-28-31 83.13 28-47-57-25-87-5 2054 28-47-57-55-97-5 28-57-57-55-97-5 2055 28-47-57-36-97-5 28-57-57-56-97-5 2055 28-47-57-36-97-5 28-57-57-57-57-57-57-57-57-57-57-57-57-57- | 2006 ENCYSTARYS ENCYSTAGGY RELIA ENCYSTAGGY ROSS ENCYSTAGGY ENCYSTAGGY RELIA THE STATISTICS R | 2005 28-17-53-18177 37-427-44077 2006 28-17-53-7925 28-17-22-4907 2006 28-17-53-7925 28-17-22-24-27-22-24-27-22-24-27-22-24-27-22-24-27-22-24-27-22-24-27-22-24-27-22-24-22-22-22-22-22-22-22-22-22-22-22- | 0300 38-47-853012 38-94-21-97-49- 1077 38-47-85.1073 38-94-71-85.18- 1073 38-47-85.1033 38-94-71-65.57- 1074 38-47-85.1033 38-94-71-51.097 1074 38-47-85.0485 38-94-71-51.097 | 0005 28-75-20-20-20-20-20-20-20-20-20-20-20-20-20- | DOM. PREVISEORY SENTIMENT BLIG. PREVISEORY DOM. 20.775,66872 25.770,68877 BLIG. 27.775,68877 DOM. 20.775,68872 25.770,68877 BLIG. 27.775,68827 DOM. 20.775,68872 27.770,68872 BLIG. 27.775,68827 DOM. 20.775,68872 BLIG. 27.775,68827 BLIG. 27.775,68827 | 100 100 | | |
| | ist atau | | | | | France Latitude 67. 81975 28*48*00.895775 81977 28*48*00.8858*5 | #FE 81578 28*#E00.2355 28*5429.5784*E #FE 81593 28*#E00.73555 28*5429.5784*E #FE 81580 28*#E00.73555 28*5429.5784*E | 5.6 81582 28'48'05,8867'5 25'54'29.188176 31° 81583 28'48'02,5787'S 25'54'29.00597'6 86' 81584 28'48'05,73'S 25'54'28.900'8 37° 81585 28'48'05,883'S 25'54'28.9177'6 | 1990 | 02 25-74-74-74-74-74-74-74-74-74-74-74-74-74- | 1,000 1,00 | 71 0000 744492157 575200777 72 0000 75450217 555212007 73 0000 754502175 555212007 74 0000 7440000055 5557120107 75 0000 7440000055 5557120107 75 0000 744000055 5557120107 75 0000 744000055 5557120107 75 0000 744000055 5557120107 75 0000 744000055 5557120107 | ### ### ### ### ### ### ### ### ### ## | | 1941 20-20-20-20-20-20-20-20-20-20-20-20-20-2 | 2010 2010 2017 | | |
| | atanipac-oʻ | | | | | John Labitude Longlude 1885 26'48'04,0732"S 25'54'90.2421" 1855 21'48'04,035'7S 25'54'60.0121" 1857 27'48'03 99'05' 37'74'48'1481" | 1854 27-48013-42075 25'54-48,53917 1859 27-48,539,512 25'54-48,53807 1860 27'48,03,812 25'54-8,53897 1861 27'48,03,812 25'54-8,53897 1862 27'48,03,812 25'54-8,53897 1863 27'48,03,812 25'54-8,53897 1864 27'48,03,812 25'54-8,53897 1865 27'48,03,812 25'54-8,53897 1865 27'48,03,812 25'54-8,53897 1865 27'48,03,812 25'54-8,53897 1865 27'48,03,812 25'54-8,53897 1865 27'48,03,812 25'54-8,53897 1865 27'48,03,812 25'54-8,53897 1865 27'48,03,812 25'54-8,53897 1865 27'48,03,812 25'54-8,53897 1865 27'48,03,812 25'54-8,53897 1865 27'48,03,812 25'54-8,5389 | 285 25'48'3.224''S 25'54'7.525'' 286 27'48'3.225'S 25'54'7.427'' 286 27'48'3.7753'S 25'54'6.947''. 285 28'48'3.7753'S 25'54'6.947''. | 1867 25'440, 1281'S 25'444, 25'1'S 25'44, 25'1'S 25'45, 25'1'S 25'4'S 25'4'S 25'4'S 25'4'S 25'4'S 25'4'S 25'4'S 25'4'S 25'4'S | 1873 28'48'03,4523"5 29'54'45,5029" 1874 28'48'03,4344"5 29'54'46,5034" 1875 38'43'43'83'5 | 2076 2174004.0357 27544.4307 1077 27400.33527 27544.4354 1070 27400.33357 27544.3357 1080 27400.33357 27544.3357 1080 27400.3337 27544.3357 1080 27400.3337 27544.3357 1080 27400.3337 27544.3357 | 18.10 MATCHESTY MATCHESTY 18.20 MATCHESTY 18.40 MATCHESTY MATCHESTY | 1890 3F 4803,0025 2F 5F 4F MAINTENERS 1891 3F 4F 4F 2F 5F 5F 4F 1861 1891 1891 1891 1891 1891 1891 1891 | 1857 28-440,24507 28'5-44,1257 1897 28-440,24517 28'5-44,1257 1899 28-440,2459 28'5-44,1257 1899 28-440,2459 28'5-44,2595 1899 28-440,2459 28'5-44,2595 1890 28-440,2457 28'5-44,2595 1891 28-440,24773 28'5-440,5595 | 1500 28*4012.26*05 23*540.245** 1500 28*4012.23*05 23*5540.225** 1500 28*4012.23*05 23*5540.225** 1500 28*4012.23*05 23*5540.225** 1500 28*4012.23*05 23*5540.225** 1500 28*4012.23*05 23*5540.225** 1500 28*4012.23*05 23*5540.23*05** 1500 28*4012.23*05** 1500 28* | 14 2 2 2 2 2 2 2 2 2 | | Priodiaender, Burger and Volkmann Land Surveyors |

| Rhino Dil and Gas Exploration South Africa Ltd |
|--|
| PLAN CONPRISING XX SHEETS OF AREAS FOR AN EXPLORATION RIGHT APPLICATION |
| The figures defined by the points A1 to A6 and B1 to B10695 |
| excluding the figures labled EX1 to EX77 |
| represents 10066.98 square kilometres of land |
| and according to information supplied by the Chief Surveyor-General include all or part of |
| 6042 farms in the provinces of Free State and KwaZulu-Natal, |
| 12 portions of un-surveyed State land in the province of KwaZulu-Natal, and |
| 5 portions of un-surveyed riverbed in the province of KwaZulu-Natal, |
| as per the accompanying lists, and for which application is made for a exploration right for petroleum in terms of section 73 of the Mineral and Petroleum Resources Dayalognest Act. 2002 (Act No. 28 of 2002). |
| sheet 28 |
| plan prepared in accordance with regulation 2(2) of the Mineral and Petroleum Resources Development Act, 2002 (28 of 2002), |
| provided that in respect of the requirements of regulation 2(2)(g) servitudes, the registration status of which is not known, are depicted according to information supplied by the Ohief Surveyor-General. |
| PASA reference no |
| APPLICANT signature date |
| PROFESSIONAL ME Straughan date |
| REGISCIALION NO. TLANSON |
| signature |
| CAME EXECUTIVE OFFICER, PETROLEUM AGENCY SA, |
| |
| |

| Rhino Oil and Gas Exploration South Africa Ltd PLAN COMPRISING XX SHEETS OF AREAS FOR AN EXPLORATION RIGHT APPLICATION The figures defined by the points A1 to A6 and B1 to B10895 excluding the figures labled EX! to EX77 | and according to information supplied by the Chief Surveyor-General include all or part of 6042 farms in the provinces of Free State and Kwazuu-Natal, and 5 portions of un-surveyed state land in the province of Kwazuu-Natal, and 5 portions of un-surveyed riverbed in the province of Kwazuu-Natal, and 5 portions of un-surveyed riverbed in the province of Kwazuu-Natal, and 5 portions of un-surveyed riverbed in the province of Kwazuu-Natal, as per the accompanying lists, and for which application is made for a exploration right for percoleum in terms of section 79 of the Wimeral and Petroleum Resources Development Act, 2002 (28 of 2002). Plan prepared in accordance with regulation 2(2) of the Mimeral and Petroleum Resources Development Act, 2002 (28 of 2002). Provided that in respect of the requirements of regulation 2(2) services in the confidence of the requirements of which is not known, are depicted according to information supplied by the Chief Surveyor-General. APPLICANT Signature date date RROFESSIGNAL Signature date RROFESSIGNAL ACTION PLSOSO77 APPLICANT SIGNATURE ACTION DATE REGISTRATION NO. PLSOSO77 | signature date CHIEF EXECUTIVE OFFICER, PETROLFIM AGENCY SA | CAPE TOWN |
|---|---|--|---|
| 12/3/346 | The The | | Revision: Date: 26 Sept 2018 |
| Co-ordinate List | The color | | Frieddender, Burger and Volkmann Land Sunsayors Ref: hypsektoardfiles/oppire/hito/our-strore Port st. Superson 7.08. 1-427 is secured from the properties of the proposition compilation of the properties of the |

| | | | | Rhino Oil and Gas Exploration South Africa Ltd |
|--|--|--|--|---|
| Co-or | Co-ordinate List | 12/3/346 | | PLAN COMPRISING XX SHEETS OF AREAS FOR AN EXPLORATION RIGHT APPLICATION |
| | | | | The figures defined by the points A1 to A6 and B1 to B10695 |
| | | | | excluding the figures labled EX1 to EX77 |
| | | | | represents 16066.98 square kilometres of land |
| | B3055 28*46'48.0702*5 B3056 28*46'48.0715"5 B3057 28*46'48.0730"5 | Point Larbude Long/toda 1831.5 28*46*48.8701*5 25*25/26/2678 1931.6 28*46/46.828*5 25*25/24444*1 1931.7 28*46/46.8164*5 25*25/25/2667*7 | Point Latitude Longique 83373 32422.24.67 237245.51.607 83376 22446.22.20.87 39724.63.000° 83177 22445.23.607° 39724.63.3306°C | and according to information supplied by the Chief Surveyor-General include all or part of |
| COLD 2446226975 STATESCHITT 2039 REGERENTS PSYSTALENT EDSPERATE COLD 25464275 COLD 254 | 83058 28"46"81369"5 83059 28"46"48.1357"5 83061 28"46"48.1357"5 | 29:3901.1177 B31.8 AFGGGRBSS 29:29:238958 29:5906.895 B31.9 AFGGGRBSS 29:23:23827 29:5906.895 B31.9 AFGGRBSS 29:23:23827 29:5906.895 B31.9 AFGGRBSS 29:25:23827 | 83379 | 6042 farms in the provinces of Free State and KwaZulu-Natal, |
| BATE TOTAL STATES | H-R7,290775 2915077 291507 24487 3806 281404 28150 28160 281404 28150 28160 | 3122 23.46.48,78275 29°22'51.8581" 3123 23°46'48,8580"5 29°22'51.546,826,7 3124 23°46'48,898"5 29°22'51.2086"7 3125 28°46'48,8847"5 29°22'51.2086"7 | ED312 28-4573-35577 2872/4-4665°E ED316 28-453-35577 2872/4-43457 ED316 2872/4-3757 ED316 2872/4-3757 ED316 ED | 12 portions of un-surveyed State land in the province of KwaZulu-Natal, and |
| 2566 274-522-7575 273-72-22-00. 246-62-2575 275- | 1647-301875 37-3096-30187E 85666-37-4646-221647 32 1647-30187-37-3096-387FE 83667 37-46-4022047 32 1647-30187-37-37-37-37-37-37-37-37-37-37-37-37-37 | 1126 25'46'44,8340'S 22'52'50,9908'' 1517 26'44,8317'S 25'52'50,7837'S 25'52'50,7837'S 25'52'50,7837'S 25'52'50'50'S 25'52'50'50'S 25'52'50'50'S 25'52'50'S 25'50'S 25'50 | 85166 25 25 55 24 40 40 57 65 65 65 65 65 65 65 65 65 65 65 65 65 | 5 portions of un-surveyed riverbed in the province of KwaZulu-Natal, |
| 1450 1440-1147 1450-1147 1550-1147 | | 11.11 20 20 20 20 20 20 20 20 20 20 20 20 20 | 1950 | as par the accompanying lists, and for which application is made for a exploration right for petroleum in terms of section 79 of the Mineral and Petroleum Resources |
| 100 | ### 1946*5 25'5105_17777 1800/6 25'446,3192'5 28'446,4935'5 25'5105_4007*6 1800/7 25'446,4935'5 28'505_4007*6 1800/7 25'46,4935'5 28'505_505_505_505_505_505_505_505_505_505 | 333 28*46*9,03657 28*24*9,2487*3333 28*5246,0227*3333 28*46*9,03657 28*5248,3349*3333 28*5248,3349*3333 28*5248,3349*33333 28*5248,3349*333333333 | 00156 124-46/51,481-475 23°52742,5058°T 813.077 28'45/51,354575 23°52742,5059°T 833.98 28'45/51,3569°T 33°52742,3568°T 80.399 28'45(51,3569°T) 23°52743,3568°T | Development Act, 2002 (Act No. 28 of 2002). sheet 30 |
| | 2 | 1540 2F-65/40,12337 297246,23597 1542 2F-64/40,1597 297246,27747 1543 2F-64-60,177 2972,44,16407 1544 2F-64-60,1597 2972,44,6375 1544 2F-64-60,1597 2972,44,6375 1544 2F-64-60,1597 2972,44,6375 | 181700 274451.248675 28724.22807 28400 28745.24807 28724.228 | Plan prepared in accordance with regulation 2(2) of the Mineral and Petroleum Resources Development Act, 2002 (28 of 2002), |
| ENGINEERING STREET STREE | 67.1 MET 19.0 MET 19. | 2 2 2 2 2 2 2 2 2 2 2 2 2 2 2 2 2 2 2 | 100 | provided that in respect of the requirements of regulation $2(2)(g)$ servitudes, the registration status of which is not known, are objected according to information semplied by the Chief Surveyor-General. |
| 1011 100 | 647.35487 29530.1726°C 6893 21*66.6240°C 21* | 20 SEE | NEXT | PASA reference no |
| E200 25450-22455 25751-2247 E200 25440-24775 25750-2457 E200 25440 E200 25440-2455 25750-22455 25750-2245 E200 25440-2455 25440-2455 25750-2455 25750-2455 25750-2455 E200 25440 25440 25440 25450-2455 E200 25440 | #64407967 29'53'03.1227" #8098 27'46'44.623') 2 46480795 29'53'03.126'(6 88099 27'46'44.623') 2 464934957 29'53'03.026'(6 8809 27'46'44.623') 2 4649349957 29'53'03.020'(6 8800 27'46'44.623') 2 4649349957 29'53'03.020'(6 8800 27'46'44.623') 2 | 3156 28*46'50.4150'5 3159 28*46'50.5866'5 3150 28*46'50.5892'5 3151 28*46'50.3283'5 | 83230 83230 19221 | |
| END. THE PRODUCTS STREET, MARKET END. DEVELOPER'S STREET, MARKET END. DEVELOPER'S | ### ### ### ### ### ### ### ### ### ## | | 3322 28.4652,84615 3323 28.4552,85375 3324 28.4652,93345 5325 28.4652,98375 3326 28.4652,98375 | APPLICANT signature date |
| 100 | 83104 83109 83109 | 75731834F 83167 2F46203943 3273246583F 2733346287E 83167 2F463048015 273346247E 83177 2F46316375 2933331837E 83177 2F46318375 2933331837E 83177 2F46318375 2933331837E | 83327 83328 83339 83230 | 18 - 1 - 26 - 26 |
| E251 2676-0-2597 2975-1-2597 2583 274-0-2577 275-2584 2865 274-0-257 275-2584 2 | Modern Ports 28 TSST01.6553** 8311.1 28 TSST04.8533** 28 TSST04.8534** < | 95/751.11.0°C 8317. 28-451.10975 28-23-46369°C 973/25.277°C 8317. 28-451.110975 28-23-46310°C 973/25.277°C 8317. 28-451.11057 28-23-45.703°C 973/25.77.0°C 9 | 8323. 274-833.14897. 20'8239.26747. 8323. 274-833.4667. 274/29.0667. 823. 274-833.4747. 274/29.0667. 823. 274-833.8747. 274/29.3477. | LAND SURVEYOR MB Straughan date Registration No. PLS0907 |
| | | | | |
| | | | | |
| | | | | signature |
| | | | | CHIEF EXECUTIVE OFFICER, PETROLEUM AGENCY SA, |
| Fitableander, Burger and Volkmann Land Surveyors Bert Wysektoadfilaslogn(rhino)on-shore 70 Box 134 Steienbech, 7509, See 1011 ar tonists, claim chemistration See 1011 ar tonists, claim chemistration | FB Table Calman and Ca | Revision: | Date: 26 Sept 2018 | CAPE LOWN |

| Co-ordinate List | FLAN COMPRISING XX SHEETS OF AREAS FOR AN EXPLORATION RIGHT APPLICATION The figures defined by the points At to A6 and B1 to B10695 excliding the figures labbad EX1 to EX77 | excluding the Tigures issues EXT to EX.// represents 10066.98 square Kilometres of land | and according to information supplied by the Chief Surveyor-General include all or part of | 8042 farms in the provinces of Free State and KwaZulu-Natal, | 12 portions of un-surveyed State land in the province of KwaZulu-Natal, and | 5 portions of un-surveyed riverbed in the province of err. KwaZulu-Netal, | as per the accompanying lists, and for which application is made for a exploration right for petroleum in terms of section 73 of the Mineral and Petroleum Resources mare Development Act, 2002 (Act No. 28 of 2002). | shet 31 | Plan prepared in accordance with regulation 2(2) of the Mineral and Petroleum Resources Development Act, 2002 (28 | provided that in respect of the requirements of regulation 2(2)(g) servitudes, the registration status of which is not known, are depicted according to information supplied by the Ohief Surveyor-General. | PASA reference no. | APPLICANT Signature date | PROFESSIONAL 26 | Registration No. PLS0907 | signature date date | CHIEF EACOLIVE OF LOCK ON AGENCE SAY |
|---|--|---|--|--|---|---|---|--|---|---|---|---|--|--|---------------------|--------------------------------------|
| 1000 1000 | 12/3/346 | | Pont Latruce Language Point Latrace Language | 28-4706.05-45 29/5709.6578*7 0555 28/4701.221673 28/4706.05-22-5 29/5709.6489*7 0333 28/4706.05157 28/4706.12-15 29/5709.4889*7 0333 28/4706.75177 28/4706.17-15 28/4706.17-15 | ###PORCENSES ################################## | ### ### ### ### ### ### ### ### ### ## | 1944 1947 1945 1977 1944 1945 | 83495 28"47"06.0003"5 28"5"5"07.4631"E 83555 28"4559.1364"5 83496 28"47"05.3512"5 28"47"5"5812 00554"5 28"4559.1364"5 83496 28"47"05.3512"5 28"47"5"5"5"5"5"5"5"5"5"5"5"5"5"5"5"5"5"5" | 140 140 | 100 100 | 29'42'05,034'C 03572 29'32'05,084'C 03573 29'32'05,084'C 03575 29'52'05,4422'E 03575 | BEST WATOLOGIC YOUNG MARK DEED WATOLOGIC DEED WATOLOGIC | 1823 27-10-2465 25-10-248 25-10-25-20775 25-26 25-26-20775 25-26 25-26-20775 25-26 25-26-20775 25-26 25-26-20775 25-26 25-26-20775 25-26 25-26-20775 25-26 25-26-20775 25-26 25-26-20775 25-26 25-26-20775 25-26 25-26-20775 | 2552 24-770-7552 57-720-820-75 2553 24-770-7552 57-720-820-75 2553 24-770-7552 57-720-820-75 2553 24-770-7552 57-720-820-75 2553 24-770-252-75 255 | | |
| | Co-ordinate List | | Winder Point Labitote Longitude Foats Latitude Longitude | 1915 1855 FFFFFEEEE 27273,040°F 1845 2772,040°F | olule ala | 18811 1884 24 10 10 10 10 10 10 10 10 10 10 10 10 10 | ENZE 284794.02555 BNZO 284794.02055 BNZO 284794.02005 BNZO 284794.02005 BNZO 284794.02005 BNZO 284794.02005 BNZO 284794.02005 | 83435 28'47'04.3458'3 83436 28'47'04.3992'5 | 8343 JE 4704.4795 8340 JE 4704.56275 8344 JE 4704.66675 8344 JE 4704.66675 8344 JE 4704.7345 | 0.2444 284704.50470 0.2442 284704.514275 0.2442 284704.504875 0.2443 284705.504875 0.2443 284705.504875 0.2452 284705.105975 0.2452 184705.105975 | 83452 28*4705.133275 83453 28*4705.133675 83455 28*4705.232175 83455 28*4705.232175 | 0.457 20-4705.00017 0.455 20-4705.07047 0.455 20-4705.07047 0.455 20-4705.0007 0.455 20-4705.0007 | 03464 28*4705,0358*7 03465 28*4705,7204*5 03467 28*4705,7755*5 03468 28*4705,7757*5 | 83459 2874793,85677 83470 2874793,85677 83471 2874795,95687 93474 2874795,97875 83474 2874795,97875 | | |

| Rhino Oil and Gas Exploration South Africa Ltd PLAN COMPRISING XX SHEETS OF AREAS FOR AN EXPLORATION RIGHT APPLICATION The figures defined by the points A1 to A6 and B1 to B10695 excluding the figures labled EX1 to EX77 | represents 10066.98 square kilometres of land and according to information supplied by the Chief Surveyor-General include all or part of 6042 farms in the provinces of Free State and KwaZulu-Natal, 12 portions of un-surveyed state land in the province of KwaZulu-Natal, and 5 portions of un-surveyed riverbed in the province of KwaZulu-Natal, and 6 portions of un-surveyed riverbed in the province of KwaZulu-Natal, and 7 portions of un-surveyed riverbed in the province of KwaZulu-Natal, and 8 section 79 of the Mineral and Fetroleum in terms of section 79 of the Mineral and Petroleum and Petroleum in terms of section 79 of the Mineral and Petroleum Resources Development Act, 2002 (Act No. 28 of 2002). Plan prepared in accordance with regulation 2(2) of the Mineral and Petroleum Resources Development Act, 2002 (28 of 2002), provided that in respect of the requirements of regulation 2(2)(9) servitudes, the registration status of which is not known, are depicted according to information supplied by the Chief Surveyor-General. PASA reference no. APPLICANT Signature APPLICANT Signature Cate 26 Sept 2018 LAND SURVEYOR MB Straughan Gate ABPLICANT REGISTRAIDONO. PLSOBOT Aga Cate PROFESSIONAL REGISTRAIDON NO. PLSOBOT Cate | Signature date CHIEF EXECUTIVE OFFICER, PETROLEUM AGENCY SA, CAPE TOWN |
|---|--|--|
| ate List 12/3/346 | 1971/1960 1971 MAY MAY | logs: reg 2.2 plan er topiss.dwg Ag Revision: Date: 26 Sept 2018 |
| Co-ordinate | The color of the | FiledBender, Burger and Voltmann Land Surveyors Ref: wps84 (sadfiles) togs in tilter) or -shore ever 15 t884000 H 172 t8 180000 H 172 t8 1800000 H 172 t8 180000 H 172 t8 1800000 H 172 t8 180000 H 172 t8 180000 H 172 t8 180000 H 172 t8 180 |

| | | | | Rhino Oil and Gas Exploration South Africa Ltd |
|--|---|--|--|---|
| ordinate | ofe list | 10/3/3/6 | | PLAN COMPRISING XX SHEETS OF AREAS FOR AN EXPLORATION RIGHT APPLICATION |
| | _ | 010/0/2 | | The figures defined by the points A1 to A6 and B1 to B10695 |
| | | | | excluding the figures labled EX1 to EX77 |
| | | | | represents 10066.98 square kilometres of land |
| Part | 1. 27.542.012.00 | 1007386776 Point Latsude Longitude Point 1282075 20°50784507-E | Paint Larqués Longleure 84255 28*48/23,4148*5 28*50/23,0775/12 | and according to information supplied by the Chief Surveyor-General include all or part of |
| 1856 | 28*48'03.067'5 28*48'03.0678'5 28*48'03.4929'5 28*48'03.4929'5 | M196 28*48*13.4625*5 M197 28*48*3.2675*5 M199 28*48*3.3861*5 M199 28*48*3.3861*5 | HASS (24-45)-123-7 29-90-53,100'E HASS (24-45)-123-7 29-90-53,100'E HASS (24-45)-123-7 29-90-23,100'E HASS (24-45)-133-14 | 6042 farms in the provinces of Free State and KwaZulu-Natal, |
| 1985 1987 | 28*48*03.703175 28*48*04.138275 28*48*04.522975 28*48*04.522975 | B4203 | 94256 28°48'28.3748"S 94261 28'48'26.8506"S 94362 28'48'27,0869"S 94363 28'48'77,0869"S | 12 portions of un-surveyed State land in the province of KwaZulu-Natal, and |
| 886 84797777 27704017 1000 1000 10705017 1000 1000 1000 10 | 28*48'04,7805"5 28*48'04,9948"5 38*48'05,2119"5 28*48'05,2119"5 | 22-2006,884-E BADG SP491,421-SS 27-2006,804-E BADG SP491,421-SS 27-2006,804-E BADG SP491,431-SS 27-2006,804-E BADG SP491,431-E BADG SP491,4 | HASS 214477.15575 27505.1517. HASS 214477.17555 27505.0517. HASS 214477.17555 27505.0517. HASS 214477.17755 27505.0517. | 5 portions of un-surveyed riverbed in the province of KwaZulu-Natal, |
| 1990 10-12-12-17-17-17-17-12-12-17-17-17-17-17-17-17-17-17-17-17-17-17- | 28'48'05.8768'5 28'48'05.0973'5 28'48'05.3098'5 28'48'05.313'5 28'48'05.323'5 | ### ### ### ### ### ### ### ### ### ## | M270 M270 M271 M274 M274 | as per the accompanying lists, and for which application is made for a exploration right for petroleum in terms of section 79 of the Winteral and Petroleum Resources Develonment Act. 2002 (Act No. 28 of 2002). |
| 1877 284731-4445 287573,2877 1865 287446,6895 287571,4875 1865 18774,63755 1877 284731-4445 287573,2877 1865 287446,6895 287526,2852 187526,2852 1877 284731-4515 287573,2877 1865 28744,62855 287526,2852 187526,2852 1878 284731-4515 287573,2857 1865 287576,2855 187576,2855 1878 284731-4515 287573,2857 187576,28545 187576,2855 1878 284731-4515 287573,2857 187576,2855 187576,2855 1878 284731-4515 287573,2857 187576,2857 187576,2857 1878 284731-4515 287573,2857 187576,2857 187576,2857 1878 284731-4515 287573,2857 187576,2857 187576,2857 1878 284731-4515 287573,2857 187576,2857 187576,2857 1878 284731-4515 287573,2857 187576,2857 187576,2857 1878 284731-4515 287573,2857 187576,2857 187576,2857 1878 284731-4515 287573,2857 187576,2857 187576,2857 1878 284731-4515 287573,2857 187576,2857 187576,2857 1878 284731-4515 287573,2857 187576,2857 187576,2857 1878 284731-4515 287573,2857 187576,2857 187576,2857 1878 284731-4515 287573,2857 187576,2857 187576,2857 1878 284731-4515 287576,2857 187576,2857 1878 284731-4515 287576,2857 287576,2857 287576,2857 1878 284731-4515 287576,2857 287576,2857 287576,2857 1878 284731-4515 287576,2857 2 | +++ | B4215 28-4871.4246"S 25720715880"E B4216 28-4871.4667"S 25°5021.6781"E B4217 28-4871.36071S 25°5021.6783"E B4217 28-4871.36071S 25°5021.6783"E B4214 28-4871.36071S 25°5021.4783"E | 84275 2E-6879-535775 94276 26-46-29-64727 94277 28-4879-625375 4478 38-4879-6455 | sheet 33 |
| Control | +++++ | HEID STATEMENTS PSYSTEMSTONE HEID STATEMENTS | M282 | Plan prepared in accordance with regulation 2(2) of the Mineral and Petroleum Resources Development Act, 2002 (28 of 2002), |
| 1886 24-79-16.18 1872-16.29 18-40 21-79-26.29 18-70-26.29 | 28*48'08 28*48'08 28*48'08 28*48'08 28*48'08 28*48'08 | H4225 ZEWENSONDEST ZENSONZARSYSE H4225 ZEWENSONDEST ZENSONZERVE H4225 ZEWENDARDYS ZENSONZERVE H4225 ZEWENDARDYS ZENSONZERSTE H4225 ZEWENDARDYS ZENSONZERSTE H4225 ZEWENDARDYS ZENSONZERSTE H4220 ZEWENDARDYS ZENSONZERSTE | 1458 TWINDLESSES 129/2012/46/72 1458 TWINDLESSES 129/2012/46/72 1458 TWINDLESSES 129/2012/46/72 1458 TWINDLESSES 129/2012/46/72 1458 TWINDLESSES 129/2012/46/72 1458 TWINDLESSES 129/2012/47/72 1458 TWINDLESSES 129/2012/47/72 | provided that in respect of the requirements of regulation 2(2)(g) servitudes, the registration status of which is not known, are depicted according to information supplied by the Chief Surveyor-General. |
| 1889 34-04-05-05-05-05-05-05-05-05-05-05-05-05-05- | 13 2000.00.00.00.00.00.00.00.00.00.00.00.00 | #424.2. 12 #5 #5 #5 #5 #5 #5 #5 #5 #5 #5 #5 #5 #5 | MASS 20 TH WAS AN AUGUST OF THE STATE OF THE | PASA reference no |
| 1995 247 C45.009 247 C45.004 247 C45 | 20 2 2000-2004 14170 2 2440-2021 2019 2 2 2500-2004 14170 2 2440-2022 2019 2 2 2500-2004 14170 2 2440-2022 2019 2 2 2500-2004 1410 2 2440-2022 2019 2 2 2500-2004 1410 2 2440-2022 2019 2 2 2500-2004 1410 2 2440-2022 2019 2 2 2500-2004 1410 2 2440-2023 2019 2 2 2500-2004 1410 2 2440-2023 2019 2 2 2500-2004 1410 2 2440-2023 2019 2 2 2500-2004 1410 2 2440-2023 2019 2 2 2500-2004 1410 2 2440-2023 2019 2 2 2 2 2 2 2 2 2 2 2 2 2 2 2 2 2 2 2 | M238 28-4872.64795 29:920.473917 M240 28-4872.11487 29:920.44318-1 M241 28-4872.34477 29:920.443975 M242 28-4872.34477 29:920.443975 M243 18-4872.34477 29:920.443975 M244 18-4872.04317 29:920.443977 | 100 | APPLICANT signature date |
| Mode March 4, 4697 March 2, 4697 March 4, 4697 March 4, 4997 March | 1 | 200 2 2 2 2 2 2 2 2 2 2 2 2 2 2 2 2 2 2 | BARC AFFECT STREET | PROFESSIONAL LAND SURVEYOR MB Straughan date Registration No. PLS0907 |
| MAGIA 25'49'412009'3 29'6215.575'5 MAGIA 28'49'51709'5 59'6913138'5 MAGIA 58'4400,4665'5 | 15 19 19 19 19 19 19 19 19 19 19 19 19 19 | 711-503.7 P-25:4 21-473.3865 75-624.01-7 | MAIN RETREGUES PSSILTER | |
| | | | | signature date |
| Fieldsander Rumer and Volkmann Land Stauwers | | | | CHIEF EXECUTIVE OFFICER, PETROLEUM AGENCY SA, CAPE TOWN |
| Ref: Wgs84/cadfiles/agmirhinolor-shore 1-87_21886400A 1-97_218858188 = meaiming@hearwey.co.za Ysept Z018 ar top158/plan toopilation Da | Dwg: reg 2.2 plan er tcp158.dwg A3 | Revision: | Date: 26 Sept 2018 | |

| NAINO U11 AND U38 EXPLOTATION SOUTH AFFICE LTD PLAN COMPRISING XX SHEETS OF AREAS FOR AN EXPLORATION RIGHT APPLICATION | The figures defined by the points A1 to A6 and B1 to B10595 | excluding the figures labled EX1 to EX77 | represents 10066.98 square kilometres of land | and according to information supplied by the Chief Surveyor-General include all or part of | 6042 farms in the provinces of Free State and KwaZulu-Natal, | 12 portions of un-surveyed State land in the province of KwaZulu-Natal, and | 5 portions of un-surveyed riverbed in the province of KwaZulu-Natal, | as per the accompanying lists, and for which application is made for a exploration right for petroleum in terms of section 79 of the Wineral and Petroleum Resources Development Act, 2002 (Act No. 28 of 2002). | sheet 34 | Plan prepared in accordance with regulation 2(2) of the Mineral and Petroleum Resources Devalopment Act, 2002 (28 of 2002), | provided that in respect of the requirements of regulation 2(2)(9) servitudes, the registration status of which is not known, are depicted according to information supplied by the Chief Surveyor-General. | PASA reference no. | APPLICANT signature date | PROFESSIONAL TO 26 Sept 2018 LAND SURVEYOR MB Straughan date Registration No. PLS0907 | | signature | CHIEF EXECUTIVE OFFICER, PETROLEUM AGENCY SA, |
|--|---|--|---|---|--|--|--|--|---|--|--|--|--|--|--|-----------|--|
| | 16 | <u>.</u> | | | Point Latitade Longiande | March Marc | M453 25'40'18.578'7 20'40'18'78'1 M454 24'40'18.48'7 20'40'18.570'1 M455 24'40'18.86'7 20'40'18.670'1 M455 24'40'18.86'7 20'40'18.670'1 M455 24'40'18.86'7 20'40'18.670'1 M455 24'40'18.59'1 20'40'18.69'1 | March Marc | B4634 25'34'38,8038'5 B4635 26'36'31.0201'3 34836 28'37'50.2457'5 | C 20 20 20 20 20 20 20 20 20 20 20 20 20 | 643 287-27-23-48917 644 21-27-27-27-27-27-27-27-27-27-27-27-27-27- | 7712 F. 1873 P. 2712.12.005 25 05.000.007 10.000.000.007 10.000.007 10.000.007 10.000.007 10.000.007 10.000.007 10.000.007 10.000.007 10.000.007 10.000.007 10.000.007 10.000.007 10.000.007 10.000.007 10.000.007 10.000.007 10.000.007 10.000.000.007 10.000.000.007 10.000.007 10.000.007 10.000.007 10.000.007 10.000.007 10.000.007 10.000.007 10.000.007 10.000.007 10.000.007 10.000.007 10.000.007 10.000.007 10.000.007 10.000.007 10.000.007 10.000.000.007 10.000.007 10.000.007 10.000.007 10.000.007 10.000.007 10.000.007 10.000.007 10.000.007 10.000.007 10.000.007 10.000.007 10.000.007 10.000.007 10.000.007 10.000.007 10.0000.007 10.0000.000 | 1824 28.72.86.33.67.5 1857 28.72.46.33.67.5 1859 28.72.45.63.87.5 1860 28.72.40.344.15 1861 28.72.46.344.15 1862 28.72.46.841.15 1863 28.72.46.8765.5 | WARF ATT ATT ATT ATT WARF ATT ATT ATT ATT WARF ATT ATT ATT WARF ATT ATT ATT WARF WARF ATT WARF ATT WARF WARF ATT WARF WARF | MARY MAD | | |
| | 12/3/346 | o i | | | Longitude | 275.044.014.1 2459. 274.041.20.21 271.054.20.21 275.04.00. | 707.51.62 \$2.000 \$2.000.22 \$59.00 \$2.000.52.00.00.00.00.00.00.00.00.00.00.00.00.00 | Company Comp | 84574 28*49'56,9114"5 84575 28*49'47,1905"5 84576 28*49'1,1905"5 | 1772-00.077 18.077 17.09.08.08.5 17.09.08.08.5 17.09.08.08.5 17.09.08.08.5 17.09.08.08.5 17.09.08.5 17.0 | 200 | 17.17.1004 10.001 | 77772.2477 77772. | Processor Proc | 97598.8011 Melto 2870498.92575 270498. 97558.80717 Melto 2870798.8005 270498. 97558.80717 Melto 287079.8055 270498. | | |
| | Co-ordinate List | | | | 28*49*14.5476*2 28*49*14.5907*3 28*49*14.7906*3 | 28"49"15, 2062" 28"49"15, 4087" 28"49"15, 6728" 28"49"15, 6728" | 28"34"58.3762" 28"34"58.3708" 28"34"58.3708" | 24-23/1.07/25/25 24-23/26/29/27/25 24-23/26/29/27/25 24-23/26/29/27/25/25/25/25/25/25/25/25/25/25/25/25/25/ | | THE CONTROL STATE STATE | 2.052.04.02.02 2.052.04.02.02 2.052.04.05 2.052.04.05 2.052.05.05 2.052.052.05 2.052.05 2.052.05 2.052.05 2.052.05 2.052.05 2.052.05 2.052 | Materians Mate | MARKALONS NOTALIANE MAIN 2015-2015-2015-2015-2015-2015-2015-2015- | Using Profession Profession Using | WHENEXES STREEMING THE WAS PROPERTY STREETS FOR STREETS STREETS STREETS FROM THE STREETS FOR STREETS F | | Friedlander, Burger and Volkmann Land Surveyors part - westel sold films nowil this not ton serve on the serve of the serv |

| Rhino Oil and Gas Exploration South Africa Ltd | PLAN COMPRISING XX SHETS OF AREAS FOR AN EXPLORATION RIGHT APPLICATION | The figures defined by the points A1 to A6 and B1 to B10695 | excluding the figures labled EX1 to EX77 | represents 10066.98 square kilometres of land | and according to information supplied by the Chief Surveyor-General include all or part of | 6042 farms in the provinces of Free State and KwaZulu-Natal, | 12 portions of un-surveyed State land in the province of KwaZulu-Natal, and | 5 portions of un-surveyed riverbed in the province of KwaZulo-Natal, | as per the accompanying lists, and for which application is made for a exploration right for petroleum in terms of section 79 of the Mineral and Petroleum Resources Development Act, 2002 (Act No. 28 of 2002). | sheet 35 | Plan prepared in accordance with regulation 2(2) of the Mineral and Petroleum Resources Development Act, 2002 (28 of 2002), | provided that in respect of the requirements of regulation 2(2)(g) servitudes, the registration status of which is not known, are depitted according to information supplied by the Chief Surveyor-General. | PASA reference no | APPLICANT signature date | 1 € | Registration No. PLS0907 | signature date | CHIEF EXECUTIVE OFFICER, PETROLEUM AGENCY SA, |
|--|---|---|--|---|---|---|--|--|--|--|---|---|--|--|---|---|----------------|---|
| | 12/3/346 | | | | M975 | H916. JET-LIZORIETS JET-LIZORIETS H917. JET-LIZORIETS H917. JET-LIZORIETS JET-LIZORIETS H917. H917. JET-LIZORIETS H917. < | M452D 28*44712.7147% 28*14200.81647 54.880 M4521 28*44712.6447% 28*1400.01747 84.882 M4522 28*44712.6447% 28*18501.17347 84.982 M4522 28*44712.6447% 28*18501.17347 84.982 M4523 28*44712.6447% 28*18501.17347 84.982 M4523 28*44710.6447% 28*18501.17347 84.982 | 14924 224203,200% 2874102,56487g to topas 14932 2647205,500% 2874205,6007 E 04985 14932 2647205,500% 2874205,6005 E 04985 14932 2647205,500% 2874205,6005 E 04987 | MANO 2014/45/2007-5 MANO 2014/47/2007-5 MANO 2014/47/2007-5 MANO 2014/47/2007-5 MANO 2014/47/2007-5 MANO 2014/47/2007-5 MANO 2014/47/2007-5 | CAGATY BA956 20°C/10.286°F 20°C/20.285°F 20°C/20.285°F LABOY BA966 20°C/20.286°F 20°C/20.285°F 20°C/20.285°F LABOY 20°C/20.286°F 20°C/20.285°F 20°C/20.285°F 20°C/20.285°F LABOY 20°C/20.286°F 20°C/20.286°F 20°C/20.286°F 20°C/20.286°F | 18-0548 2007-20-2475 2007-20-2 | 86945 28°41,34,00035 86445 28°415,23,324,32 86445 28°415,23,324,32 86945 28°415,23,0185 86950 28°415 86950 | MESS 2F41/44,7004 2F2F434,247 19013 2F470266065 19023 2F470260665 19023 2F470266065 19023 2F470266065 19023 2F470260665 19023 2F470260665 19023 2F470260665 19023 2F47026065 19023 2F470260 | 84556 28*4147.35467.86*88.86*8 | 1000 1000 | MARIN DEL GELLAMON DE BELLON DESON DEVENDES DE DEPLEMENT SALLE DET ENCLUSIONE DE PETATORIEN DESON DEVENDES DE PETATORIEN SALLE DET ENCLUSIONE DE PETATORIEN DES DEVENDES DE PETATORIEN DE ANATORIEN DE SELECTIONES DE PETATORIEN DES DEVENDES DE PETATORIEN DE L'ANGEL DES DE SELECTIONES DE PETATORIEN | | |
| | Co-ordinate List | | | | 12275 2875/04.21095 BANS 2874/481877 387700.89947 BASS 28473/6967 28770 | 28'42'16,7694'5 28'42'15,7330'5 28'42'15,7330'5 | 2.000 2.000 2.000 20.07.04.07 20.07.04.00 10.00 20.07.04.00 10.07. | 211/15/21/21/21/21/21/21/21/21/21/21/21/21/21/ | Control Cont | 3605 | ACRES SERVICATES: 6401 SERVICATES SETTINGNESS HATELONGS HATELONGS SETTINGNESS | March Application March | SALES (2016) AND AND TOTAL STATEMENT BRIDGE STATEMENT BRI | 100 | | | | |
| | | | | | State the section of | ### 17.000.00.00.00.00.00.00.00.00.00.00.00.0 | | ### #### 1746/2022/2018 (1746/2018) #################################### | 1968 27.01.21.15 19.22.05587 19.07 19.07 1969 27.01.21.15 19.22.05587 19.07 19.07 1969 27.01.21.15 19.22.05587 19.07 19.07 1969 27.02.21.15 19.07.21.2087 19.07 1969 27.02.21.15 19.07.21.2087 19.07 1969 27.02.21.15 19.07.21.2087 19.07 1969 27.02.21.15 19.07.21.2087 19.07 1969 27.02.21.15 19.07.21.2087 19.07 1969 27.02.21.15 19.07.21.2087 19.07.21.2087 1969 27.02.21.15 19.07.21.2087 19.07.21.2087 1969 27.02.21.15 19.07.21.2087 19.07.21.2087 1969 27.02.21.2087 27.02.21.2087 19.07.21.2087 1969 27.02.21.2087 27.02.21.2087 19.07.21.2087 1969 27.02.21.2087 27.02.21.2087 19.07.21.2087 20.02.21.21.21.21.21.21.21.21.21.21.21.21.21 | 84685 28*16*18.586*73 28*233:38.58*78 84755 28*25*28 84696 28*25*28*1000.58*78*78 84785 28*25*28*1000.58*78*78 | 14600 2015/2014/00 2015/2014/01 2015/2014/0 | HOR STORAGES STORAGES SHOW SHOW SHOW STORAGES SHOW SHOW SHOW SHOW SHOW SHOW SHOW SHO | Hard | 100 | | HATTA TRACETURES TRANSCORES (1979) BLACES HATTA TRACETURES TRACETURES (1979) BLACES HATTA TRACETURES TRACE | | Friedsender, Burger and Volkmann Land Surveyors |

| Rhino Oil and Gas Exploration South Africa Ltd | PLAN COMPRISING XX SHEETS OF AREAS FOR AN EXPLORATION RIGHT APPLICATION | The figures defined by the points A1 to A6 and B1 to B10695 | excluding the figures labled EX1 to EX77 | represents 10066.98 square kilometres of land | and according to information supplied by the Chief Surveyor-General include all or part of | 6042 farms in the provinces of Free State and KwaZulu-Natal, | 12 portions of un-surveyed State land in the province of KwaZulu-Netal, and | 5 portions of un-surveyed riverbed in the province of KwaZulu-Natal, | as par the accompanying lists, and for which application is made for a exploration right for petroleum in terms of section 79 of the Mineral and Petroleum Resources Development Act, 2002 (Act No. 28 of 2002). | sheet 36 | Plan prepared in accordance with regulation 2(2) of the Mineral and Petroleum Resources Development Act, 2002 (28 of 2002), | provided that in respect of the requirements of regulation $2(2)(g)$ servitudes, the registration status of which is not known, are depicted according to information supplied by the Chief Surveyor-General. | PASA reference no | APPLICANT signature date | PROFESSIONAL LAND SURVEYOR NB Straughan date Registration No. PLSO907 | | signature date | CHIEF EXECUTIVE OFFICER, PETROLEUM AGENCY SA, | CAPE TOWN |
|--|---|---|--|---|--|--|--|---|--|---|--|--|---|--|--|--|----------------|---|--|
| | | | | | Puint Latitude Longitude 1853 28-224-4073*E | 25334 25334 25334 | 5541 | 2346 | 1850 20 20 20 20 20 20 20 | 15356 16357 | 85360 85360 85360 85363 85363 | 100.00 | E 85373 APRISSA, SAZZIOLARGE E 85374 APRISSA, SAUTS DETZILLIONE E 85375 APRISSA, NATITS SETZILLIONE E 85376 APRISSA, NATITS SETZILLIONE | 6017 202 | 1888 37874-18075 3877-156895 4878-18089 4878-18 | 1839 1875 | | | Da+e: 28 Sen+ 2018 |
| | 12/3/346 | | | | Longitude Podri Ludizade Longflude Longflude 12472,4387 2845,530815 28725-939991 | 5276 5277 5278 5279 | 12.19.4.0327 | 52285 85286 85286 | 5229 5229 5229 5229 5229 5229 | MS296 28"40'S1.6218"S B5297 28"40'S1.3584"S | 72.12.13.53.7 8259 27.49.52.7 87.12.24.97 72.12.13.53.7 8259 77.49.52.19 77.22.24.57 72.12.19.35.7 8250 77.49.61.13 77.22.24.57 72.12.19.30.7 8350 77.49.75.7 77.22.20.67 72.12.19.00.7 8350 77.49.75.7 77.22.20.67 72.12.19.00.7 8350 77.49.75.7 77.22.20.67 72.12.19.00.7 8350 77.49.7 77.22.20.67 72.12.19.00.7 8350 77.49.7 77.22.20.67 72.12.19.00.7 8350 77.49.7 77.22.20.67 72.12.19.10.7 77.22.20.7 72.12.19.10.7 77.22.20.7 72.12.10.7 77.22.20.7 72. | 85305 85308 85308 85308 85308 85308 85310 85310 | 05333 28*4078.175675 BS314 28*40737.8101°5 BS315 26*4073.4317°5 BS316 28*4074.436.4762°5 | ### ################################## | 15325 15326 15326 15326 15320 15330 | 2206.558°C 8559 28-021.8893°S 28-721-84803°C 72706.558°C 8559 28-021.8893°S 28-727-84803°C 72706.7881°C 8559 28-021.8893°S 28-721-84803°C 72706.7881°C 8559 28-021.8893°S 28-721-84803°C 72706.7881°C 8559 28-727-84803°C 72706.7881°C 72706.7 | | | |
| | Co-ordinate List | | | | | 2 2F*157,828** 28*211,23763** B5216 21 7 2F*125,6724* 28*2113,521** B5219 23 2F*152,4245* 28*2113,501** B5219 23 2F*152,631,075* 28*213,46630** B5218 23 | 85220 2 85221 2 85222 2 85222 2 | 6 85256 2 2 85256 2 2 85226 2 2 85226 2 2 85227 2 3 | | E 85236 2 | E 85240 2 E 85240 2 E 85240 2 E 85241 2 | #5246 #5246 #5246 #5246 # 8524 # 85250 # 85250 | 1 85253 1 85254 1 85256 1 85256 | 2 65263 JF-4106.28 | 60 10.75 427 0.2750 3. 65 70.75 427 0.2750 3. 10 70.75 427 0.9250 3. 50 70.75 427 0.9250 3. 52 70.75 427 0.9250 3. 52 70.75 427 0.9250 3. | 1812 1812 1814 | | | n\rhinolon-shore |
| | | | | | oirs Lateude Langtude Point Latinude Langtude Const. 18 (26 14 1,26072) 28 (2014,126072) 28 | XG95 SEP473.574575 28-190.02127 EXOS 28-1733.64275 | Company Comp | \$504. \$25.00.2337\$ \$25.03.2032\$ \$1504. \$25.02.2033\$ \$25.03.2032\$ \$505. \$25.02.2032\$ \$25.03.2032\$ \$150. \$25.03.2032\$ \$25.03.2032\$ \$506. \$25.02.2032\$ \$25.03.2032\$ \$15.00. \$25.03.2032\$ \$25.03.2032\$ \$506. \$25.02.2032\$ \$25.03.2032\$ \$15.03.2032\$ \$25.03.2032\$ \$25.03.2032\$ \$506. \$25.02.2032\$ \$25.03.2032\$ \$15.03.2032\$ \$25.03.2032\$ \$25.03.2032\$ \$506. \$25.02.2032\$ \$25.03.2032\$ \$15.03.2032\$ \$25.03.2032\$ \$25.03.2032\$ \$506. \$25.02.2032\$ \$25.03.2032\$ \$15.03.2032\$ \$25.03. | March Marc | 1505 28-4270.6637'S 28-19-31-5366'F 80316 28-4156.362'S 28-70-90.3805 28-70-40.6334 85337 28-4157.362'S 28-70-40.6334 | 100 | Fig. 2017-15-99 Particular State 2017-15-99 Particular Particul | BSD3 28*44-6.40.1*3 28*19-195.0CVT 65.13 21*42*0.1250*7 78*71*06.0B 9594 28*14-6.46.1*3 28*21*20.20.29*3 28*21*06.259*7 <td>0007 TATALOGUES SETUDADES ESSE TRANSPORT SETUDADES SETUD</td> <td>2005 M. WENGERS METODRAFT ENG METODRAFT STEEDS. 2005 M. WENGERS METODRAFT ENG METODRAFT STEEDS. 2006 M. WENGERS METODRAFT ENG METODRAFT STEEDS. 2009 METODRAFT S</td> <td>0000 NEW CALLES PERFORMENT (BESS) NEW CONDENS NEW DESCRIPTIONS OF NEW CALLES PERFORMENT (BESS) NEW CONDENS NEW CALLES NEW</td> <td></td> <td></td> <td>Friedlaender, Burger and Volkmann Land Surveyors Part: words/carifillaetoom/chinnton.shore</td> | 0007 TATALOGUES SETUDADES ESSE TRANSPORT SETUDADES SETUD | 2005 M. WENGERS METODRAFT ENG METODRAFT STEEDS. 2005 M. WENGERS METODRAFT ENG METODRAFT STEEDS. 2006 M. WENGERS METODRAFT ENG METODRAFT STEEDS. 2009 METODRAFT S | 0000 NEW CALLES PERFORMENT (BESS) NEW CONDENS NEW DESCRIPTIONS OF NEW CALLES PERFORMENT (BESS) NEW CONDENS NEW CALLES NEW | | | Friedlaender, Burger and Volkmann Land Surveyors Part: words/carifillaetoom/chinnton.shore |

| Rhino Oil and Gas Exploration South Africa Ltd PLAN COMPRISING XX SHEETS OF AREAS FOR AN EXPLORATION PYENT APPITATION | High APPLICATION The figures defined by the points A1 to A6 and B1 to B10695 | excluding the figures labled EX1 to EX77 | represents 10066.98 square kilometres of land | unional processes terror and processes terror and processes terror and processes the Chief chief C | ### 6042 fards in the provinces of Free State and ################################### | randours promoter in the province of randours province province of randours province province of randours province pr | PINICALS MENULAMENT 5 PORTIONS OF UN-SURVEYED L'AVETBED IN THE PROVINCE OF PINICAL MENULAMENT NATURE | ### Spirited ### Sp | Elelele | Plan prepared internation 2(2) of the monatorial internation 2(2) of the Mineral and Petroleum Resources Development Act, 2002 (28 privates integral integral and Petroleum Resources Development Act, 2002 (28 privates integral in | PERSONAL REPORTED TO THE PROPERTY OF TRANSPORT OF THE REQUIREMENTS OF TRANSPORT REPORTS OF TR | ANTALONS ANTENDED TO THE CONTROL OF THE CHIEF SURVEYOR GENERAL TO THE CHIEF SURVEYOR GENERAL TO THE CHIEF SURVEYOR GENERAL THE CHIEF SURVEYOR SURVE | PPALADOR ZENELAZORY PEZPLAZOR ZENELAZORY PEZPLAZOR ZENELAZORY PEZPLAZORY ZENELAZORY PEZPLAZORY ZENELAZORY | ANTHRADY STOCKASSIV RETAINERS STOCKASSIV RETAINERS STOCKASSIV APPLICATION APPLI | 26725134650°E 28725131600°E | | PROGRAMMENT REPORTED AND SURVEYOR MB Straughan date TETESANT REPORTED NO. PLS0907 | TPTS ALLT TATGETARDET. | signature | CHIEF EXECUTIVE DEFICES. PETROL FIN AGENCY SA. | |
|---|--|--|---|--|--|--|--|--|---|--|--|--|---|--|--|--|--|--|-----------|--|--|
| | 12/3/346 | | | 15635 25.37.28.1920'S 15636 27.37.28.4861'S 15636 27.37.28.7565'S | B5538 28"3"723 3649"5 28"24/41,753"5 B1659 B1659 B173"20,700"8"5 28"24/41,753"5 B1669 B173"20,640,75 28"24/41,353"5 B1700 B170 | | 85645 28*37*34.2677*5 85647 28*37*34.5054*5 85648 28*37*34.5052*3 | ###################################### | 85657 28737273755 85657 2873736.198575 85658 287374.978675 84689 2873734.978675 | | ### ### ### ### ### ### ### ### ### ## | 8507 26778,5087 2825,124,695 8667 26778,5087 26722,4087 8573 8667 26778,5087 26723,1047 8573 8667 26778,5087 26723,1047 8573 8673 2673,134,5667 26733,0775 8573 | | ZETATOLAJON'L SIGNO ZETATOLAGON ZETATOS 2004-1 00710 207401. ZETATOLAJON'L SIGNO ZETATOLAGON ZETATOLAJON'L SIGNO | 15000 1617 1617 1617 1617 1617 1617 1617 1 | 25.1479.09.789.78 | 93.000 1.0000 2.00000 2.0000 2.0000 2.0000 2.0000 2.0000 2.0000 2.0000 2.0000 2.00000 2.0000 2.0000 2.0000 2.0000 2.0000 2.0000 2.0000 2.0000 2.00000 2.0000 2.0000 2.0000 2.0000 2.0000 2.0000 2.0000 2.0000 2.0000 | 41,3847" 55694 2677,28,1579" 28728,3488" 18574 2 | | | |
| | Co-ordinate List | | | 88575 2ET3752A62TS 88576 2ET3757A63175 88577 2ET3757A6957S | 85578 287755.174475 85579 2873753.076275 8580 2873751.004375 85581 2873749.195875 | 85582 28737-25157-5 85583 28737-47.2514"5 85594 28737-45.2854"5 85585 28737-46.0034"5 | 85586 2873745,076475 85587 2873742,982675 85588 2873740,78375 | 88591 2877-35,3586'S 88591 28777-36,6130'S 88592 28777-36,6130'S 88594 2877-35,2004'S 88595 2877-33,8033'S | 05596 28°3733,0777°5 05597 28°3732,1960°5 NSS98 28°3731,487°5 85599 28°3730,6207°5 | 105000 1277725540575 10500 127777425 10500 1277777425 10500 1277775 | 85695 287372570647 85606 2873772673 85609 2873732837 85609 2873732855 | 85611 28772728575 85612 287726.708175 85613 1877726.28175 85614 187724.407575 | 18616 28:3723.29915 18616 28:37.22.2945 18617 28:37.22.996375 18638 28:37.18.996375 | 88639 28-37-18-3567-5 85620 28-37-17-8-1557-5 85621 28-37-17-84-17-5 85622 28-37-17-81957-5 | MSG14 2873717.848973 MSG15 2873717.875973 MSG16 2873717.875973 | 85028 28"37"20.6565"5 85028 28"37"20.6565"5 85629 28"37"21.6354"5 | 20 50 00 50 00 50 50 50 50 50 50 50 50 50 | 28'38'00.6573' | | | |
| C | Co-C | | | Labbade Longloide Physic Labbade Department D | 9942,0025 272726,5907 8648 287896,0275 287212,3347 85518 9944,6005 272726,5007 8649 287990,02175 287215,1341 85518 8559 9940,6005 272726,9007 8649 28790,02175 287215,1341 85519 8559 9940,1005 27272,9007 8649 28790,02175 287215,1347 85519 | 999-3117 3722347447 1646 372043915 37313.6378 1852 973.0307 3722323897 1844 372856105 372343878 8553 974.0377 37224.8871 8844 372956175 37274,4327 976.0377 37224.871 1844 37295,5395 37274,1276 8553 | 99.24407 2F229.0407 B946 2F982.5875 ZF274.7878 B556 972.4602 2F274.5927 B467 2F982.5975 ZF274.7877 B557 974.707 ZF274.5272 B468 ZF874.5377 ZF274.7877 974.707 ZF274.5272 B468 ZF874.5377 ZF274.54077 B552 974.707 ZF274.68277 B469 ZF874.7873.77 ZF274.64277 B552 | SALL AFFILIADES PARTICIPATE (SALL AFFILIADES) PARTICIPATE (SALL AF | 973.13075 197252.07467 BM35 28785.44875 287279.74687E 85556 977.58885 287252.58956 BM37 287852.56875 287279.07687E BS557 977.58885 287252.5867E BM37 287852.56375 2872792.0697E BS558 977.5878.74075 287252.5667E BM37 287852.56475 2872792.5637E BS558 | Trigoro 11/275.0487 Bale Trigoro 13047 BTD174.0097 BSGO PERMIT STREET BSGO | 7-1807 224971 224972 224 | 15,550-0 10 05.520-0 10 0500 1 | 70.3887 31720.84177 6649 347807.7649 377374.85577 6555 70.07779 31720.8547 8649 347877.2649 32737.85477 6557 70.0779 31720.8577 8649 347877.2649 37737.85477 6557 70.0649 34720.8775 8649 347878.3677 8527 | 1.04/27 2172106.785% (1000 2179.142307 217718.13027 18559 1.100177 2172106.785% (1000 217918.28579 217718.13027 18559 1.100177 217210.782% (1000 217918.28579 217718.13027 18559 1.100177 217210.782% (1000 217918.2858 217818.13027 18559 217818 | AND THE STATE OF T | 09.5635°S 28.72314,0300°C 05507 28.9547,0277°S 28.2345,8800°C 05568 09.6845°S 28.72314,03145°C 05508 28.7244,03037°S 28.7344,03557°C 05508 09.7863°S 28.72314,0355°C 05508 28.7244,02323°S 28.7244,03553°C 05508 | 12,347 1 10 12,3259 1 10 10 10 10 10 10 10 10 10 10 10 10 1 | PTLANOYS DESERBANCE NSSM DEFELLOTS'S DEPERTMENT NSSM | | | |

| Rhino Oil and Gas Exploration South Africa Ltd | PLAN COMPRISING XX SHEETS OF AREAS FOR AN EXPLONATION RIGHT APPLICATION | The figures defined by the points A1 to A6 and B1 to B10695 | excluding the figures labled EX1 to EX77 | represents 10066.98 square kilometres of land | and according to information supplied by the Chief Surveyor-General include all or part of | 6042 farms in the provinces of Free State and KwaZulu-Natei, | 12 portions of un-surveyed State land in the province of KwaZulu-Natai, and | 5 portions of un-surveyed riverbed in the province of KwaZulu-Natal, | as per the accompanying lists, and for which application is made for a exploration right for petroleum in terms of section 79 of the Mineral and Petroleum Resources Development Act, 2002 (Act No. 28 of 2002). | sheet 38 | Plan prepared in accordance with regulation 2(2) of the Mineral and Petroleum Resources Development Act, 2002 (28 of 2002), | provided that in respect of the requirements of regulation 2(2)(g) servitudes, the registration status of which is not known, are depicted according to information supplied by the Chief Surveyor-General. | PASA reference no. | APPLICANT signature date | PROFESSIONAL MB Straughan date | | signature | CER, PETROLEUW | ניאין ב וליט |
|--|---|---|--|---|---|---|---|--|--|---|--|---|--|--|--|--|-----------|----------------|--|
| | 12/3/346 | | | | e Poor Lattice Langhate Poor Lattack Langhage | 15995 15997 15998 | 86000 86000 86000 | 86004 86005 86005 | 11 1000 10 | 86016 | 15.00 10.0 | 86085 86086 86089 86090 86090 | 111 1801 1842 1 | 8668 378-281.01775 31.078-8.6617 80037 800 | YET COLUMN TO THE STANDAY TO THE STANDAY THE STAND | NOT 1 1990. A SE SECULO TO SECULDATE NOTE AS EXCHANGE AND SECULDATE NOTE ASSESSED TO SECULDATE NOTE ASSESSED. | | | Revision: Date: 26 Sept 2018 |
| | Co-ordinate List | - | | | हरहीकरा नगर्मा भन्द नगर्मीका रहतामा आस्त्र महाक्षेत्रका कर्मामा अस्त्र स्थापन भन्द | 85935 28-36-41,60,7% 85936 28-36-42,4537% 85937 28-36-42,2436% 85938 28-36-42,75607% | 85940 2873641,63957 85941 2873640,461175 85942 2873638,76675 86942 2873638,76675 | 85944 85945 85945 85947 | 26745.545.50175.6945.50175.6945.50175.6945.5945.5945.5945.5945.5945.5945.594 | 1717 1817 1817 1818 | 85958 2816.34.62015 85950 2816.34.43715 85952 28195.34.43715 85952 28195.34.4375 85953 28195.34.4375 | 1519 2015-06-01-0-0-0-0-0-0-0-0-0-0-0-0-0-0-0-0-0 | SECTION REPORTATIVE REPORTATIVE RESC. SEPTIOLATE SECTION RESE. SECTION RESC. SECTION RESCRIPTION RES | SEPTIMATES PROFESSIONES SEPTIMATION SEPTIMATES | 1800 2979/03/19/15 2878/46/20/1 1864 1979/27/20/1 1855 2879/24/2 1855 2879/24/2 1855 2879/24/2 1855 2879/24/2 1855 2879/24/2 1855 2879/24/2 1855 2879/24/2 1855 2879/24/2 1855 2879/24/2 1855 2879/24/2 1855 2879/24/2 1855 2879/24/2 1855 2879/24/2 1855 2879/24/2 1855 2879/24/2 1855 2879/24/2 1855 2879/24/2 1855 2879/24/2 1855/2 2879/24/2 1855/2 2879/24/2 1855/2 2879/24/2 1855/2 2879/24/2 1855/2 2879/24/2 1855/2 2879/24/2 1855/2 2879/24/2 1855/2 2879/24/2 1879/24/2 | MAIN MAINTAGART MAIN MATHEMATOR MAIN MATHEMATOR MAIN MATHEMATOR M | | | Fibalbackate linger and Okonson Land Surveyors Ref: wgs84.cadfiles/cadfiles/cadfiles/ogm/thing/on-sione PCI_cadfiles/cadfiles/geocamony.com Nesh 2018 et tap158.pdm Ong: reg 2.2 pian er tap158.dm A3 |

| Rhino Oil and Gas Exploration South Africa Ltd PLAN COMPRISING XX SHEETS OF AREAS FOR AN EXPLORATION RIGHT APPLICATION | The | excluding the figures labled EX1 to EX77 | represents 10066.98 square kilometres of land | and according to information supplied by the Chief Surveyor-General include all or part of | 68/16 26-36/21,4636/5 28/31/41,2063/5 36/42 28/31/21,20/21/2 28/31/41,2063/5 36/43 28/31/21,20/31/41/41,20/31/41/41,20/31/41/41,20/31/41/41/41/41/41/41/41/41/41/41/41/41/41 | TOT NATE ATTACABLE TRANSPORTED TO THE DESCRIPTION OF UN-SURVEYED State land in the province of National Articles o | 2 2 2 2 2 3 3 3 3 3 3 3 3 3 3 3 3 3 3 3 | 86430 287627.08575 86431 287627.28687 86432 287627.58687 8643 287627.58687 8643 287627.58687 8643 287627.58687 8643 287627.58687 | ### (Mark 16 ### 18 #### 18 ### 18 ### 18 ### 18 ### 18 ### 18 ### 18 ### 18 #### 18 #### 18 #### 18 #### 18 #### 18 ######## | B4439 18730.303 B440 28730.313 B441 28730.3130 B644 28730.32,104 B644 28730.32,552 | the transfer and the control of the requirements of the requirement and the requirements of the requirement of the requirements of the requirement of the requi | B6452 28'95'95,008 B6453 28'95'95'9143 B6454 28'95'95'95'95'95'95'95'95'95'95'95'95'95' | 22 | MARCH MARCH MATERIAL | Registration No. (1 Service) are assessed in the statement of the statemen | signature date | |
|--|---------------------------|--|---|--|---|--|---|--|--|--|--|---|----|---|--|----------------|--|
| | Co-ordinate List 12/3/346 | | | | 100 100 | | 66.005 327-527-64706 287-317-53-3058F 66505 | 1909 24 TO 12.207 1840 27 TO 12.00 1800 27 TO 12.00 27 TO 12.00 | 86314 2675610,31467 2813194,1517F 86376 287360,32067 | 66329 2873619454545 66321 287361931575 86322 287361931575 86323 287361931575 | HESM 2879/213000578 HESME 2879/213000578 HESME 2879/213000578 HESME 2879/213000578 HESME 2879/21300978 HESME HESME 2879/21300978 HESME H | B053 | | 86345 28*75*00463*5 86345 28*75*00463*5 86347 28*75*00463*5 86349 28*75*004723*3 86349 28*35*004723*3 | REST ZTESSLESSES ZENTINZASSES SECTION | | |

| | | Rhino 0:1 and Gas Exploration South Africa Ltd |
|--|--|--|
| | | PLAN COMPRISING XX SHETS OF ABEAS FOR AN EXPLORATION RIGHT APPLICATION |
| Co-ordinate List | 12/3/346 | The figures defined by the points A1 to A6 and B1 to B10695 |
| | | excluding the figures labled EX1 to EX77 |
| | | represents 10066.98 square kilometres of land |
| | te Longtude Pain: Lactude Longtude 1997s 12-13-100 625-7 66775 22-505-00164"5 28-33 1-35 3AFE | and according to information supplied by the Chief Surveyor-General include all or part of |
| 86656 78"82"A,5671"3 78"32"A6,7380"T 8673 86657 78"82"A,243"5 28"32"A,5366.7" 8673 86658 78"82"A,243"5 28"32"A,5366.7" 8673 86659 78"82"A,53"5 78"82"A,53"5 8673 | 775 28'36'18.6831"5 777 28'36'18.4080'5 778 28'36'17.8358'5 | 6042 farms in the provinces of Free State and KwaZulu-Natal, |
| | 2873703,8509°E 2873704,9185°E 2873705,3185°E | 12 portions of un-surveyed State land in the province of KwaZulu-Natal, and |
| B6654 ZETS/21044N/67, 28/12/48,89695 B672, B6655 ZETS/219,64497 ZETZ/49,64497 B672, B6656 ZETS/21,97497 ZETZ/20,89675 B672, B6657 ZETS/21,9749 ZETZ/20,89675 B672, | 5785 24.3574°S 5785 24.3574.3517°S 5785 24.3573.9081°S 5787 24.3573.4233°S | 5 portions of un-surveyed riverbed in the province of KwaZulu-Natal, |
| 1000 2007.01.01.01.01.01.01.01.01.01.01.01.01.01. | | as per the accompanying lists, and for which application is made for a exploration right for petroleum in terms of section 79 of the Mineral and Petroleum Resources Development Act, 2002 (Act No. 28 of 2002). |
| | 81818 | sheet 40 |
| MAGTH TESTER ALLESS TESTER ARRITHMENT TESTER ALLESS | | Plan prepared in accordance with regulation 2(2) of the Mineral and Petroleum Resources Development Act, 2002 (28 of 2002), |
| 100 M | 1 | provided that in respect of the requirements of regulation 2(2)(g) servitudes, the registration status of which is not known, are depicted according to information supplied by the Chief Surveyor-General. |
| 100 | 88888 | PASA reference no. |
| 1000 | 1998 1998 1998 1998 1998 1998 1998 1998 | APPLICANT ATTENDED |
| E 66703 28°322.67703 28°3256.5005°CE E 66704 28°1527.2754°S 28°3256.8586°CE E 86705 28°352.2754°S 28°3256.8544°CE E 86705 28°3527.0635°S 28°325.37546°CE | INTO STREAMS STREAMS GROUN STREAMS | (|
| 66707 27-96-52-5 28-34-58-68-55 66708 27-96-68-52-53-53-53-53-53-53-53-53-53-53-53-53-53- | 1992 | PROFESSIONAL 26 Sept 2018 LAND SURVEYOR MB Straughan date Registration No. PLS0907 |
| 550 1850 187900.04-5 2020.04-51 2 | NUMBER NUM | |
| | | Adaption date |
| | | signature CUTIVE OFFICER, PETROLEUM |
| Friedlander, Burger and Volkmann Land Surveyors Ref: wyse4.cad*ilas\capt\rinkino\con-shcre Posex is Stelenoca, 7295 Ref: wyse4.cad*ilas\capt\rinkino\con-shcre | Date: 26 Sept 2018 | CAPE TOWN |

| Rhino Oil and Gas Exploration South Africa Ltd PLAN COMPRISING XX SHEETS OF AREAS FOR AN EXPLORATION RIGHT APPLICATION | The figures defined by the points A1 to A6 and B1 to B10695 excluding the figures labled EX1 to EX77 | represents 10066.88 square kilometres of land | and according to information supplied by the Chief Surveyor-General include all or part of | water 6042 farms in the provinces of Free State and KwaZulu-Natal, Park Natal | 12 portions of un-surveyed State land in the province of KwaZulu-Natal, and KwaZulu-Natal, and | 5 portions of un-surveyed riverbed in the province of Mazulu-Natal, | as per the accompanying lists, and for which application is made for a exploration right for petroleum in terms of section 79 of the Mineral and Petroleum Resources Development Act, 2002 (Act No. 28 of 2002). | 3.12 | Plan prepared in accordance with regulation 2(2) of the Mineral and Petroleum Resources Development Act, 2002 (28 2002), | provided that in respect of the requirements of regulation 2(2)(g) servitudes, the registration status of which is not known, are depicted according to information | Supplied by the Chief Surveyor-General. Supplied by the Chief Surveyor-General. Surveyor-General. | 7-05-7 1 FIRE PICE IIO. | A-PLICANT Signature date | DEPTERSORANI | R WB Straughan No. PLSOB07 | 1.00 1.00 1.00 1.00 | signature date | CHIEF EXECUTIVE OFFICER, PETROLEUM AGENCY SA, |
|--|--|---|--|--|--|---|--|---|---|---|--|---|--|--|---|--|----------------|--|
| 12/3/346 | | | Applied 1967 1967 Latter Company and Applied 1967 Latter Compa | *** A CONTROL OF THE TRANSPORT OF THE TRANSPORT OF THE TRANSPORT OF TR | ### ### ### ### ### ### ### ### ### ## | 87084 28'32'30.5888'S 87085 28'32'27.3009'S 87086 28'32'20.3758'S 87087 28'32'15.77'5 | | ## 2000 2011/27 2012/2006 2012/2012/19/3 2012/2012/19/3 2012/2012/19/3 2012/2012/19/3 2012/2012/2012/2012/2012/2012/2012/2012 | E. S. SEVABLETT TOTO SETTLEMENT PRINTED SETTL | 25. \$2.500.00447; \$19.90 \$311.00525; \$2.500.00444 \$191.004.202.55; \$2.500.00444; \$191.004.202.55; \$2.500.00444; \$191.004.202.55; \$2.500.00444; \$191.004.202.55; \$2.500.00444; \$191.004.202.55; \$2.500.00444; \$191.004.202.55; \$2.500.00444; \$191.004.202.55; \$2.500.00444; \$191.004.202.55; \$2.500.00444 | The Control of Contr | 15 15 15 15 15 15 15 15 | 12 REDEALD 12 REPUBLICA 18 18 18 18 18 18 18 1 | F7.124 227.259.863.075 237.359.675.75 873.46 873.85 87.125 287.259.768.05 287.402.368.75 873.85 873.85 87.127 287.259.768.75 873.85 873.85 873.85 87.127 287.959.768.75 873.85 873.85 873.85 | 13 (278) M. | SS WENGARDT DELT BYDAMENS MYSLOGET DISS PROSECUE DEPOCARS SS WENSTAMMENT BYDAMENT WENTSCHOOL DISS BYDINGHERS BYDAMENTS SS WENSTAMMENT BYDAMENT WENTSCHOOL DISS BYDINGHERS BYDAMENTS SS WENSTAMMENT BYDAMENT WENTSCHOOL DISS BYDINGHERS BYDAMENTS | | Davision |
| Co-ordinate List | | | LARTAD LONGLOGE NAME LANGLAGE FAME FAME FAME FAME FAME FAME FAME FAM | 17-05-13,4447 37-340,407E 18655 37-60,111,0075 37-541,60772 17-55,604,0075 37-541,60772 37-541,6072 | 26 VOL. 2007 INFERTABLES 18 VOL. 2004 27 VOL. 4007 27 VOL. 2004 10 VOL. 2004 27 VOL. 2007 18 VOL. 2004 | Wischights Designation Designation Prefix Languages Designation Designation | | ### ### ### ### ### ### ### ### ### ## | THE PERSONS TRANSPORT THE PERSONS THE PERSONS THE PERSONS | ON CONTRACTOR TO THE CONTRACTOR TO THE STREET, THE STR | 1975 1974 1974 1974 1975 | 12-563,1,054-7 28-2444,148-7 1000 27-17-17-17-17-17-17-17-17-17-17-17-17-17 | ### ### ### ### ### ### ### ### ### ## | 29/10/26/207 | ### 2000 FEBREARY ### 2014 AND ### 2015 AND | | | Feft wps4/cacfilesiags mino(cn-share |
| | | | Pathe Lathode Longitude Pages 96335 28735415,3018°S 287394,6450°E Belgys | MARCO 20'10'12, ACLU'S 20'13'15, SGAT'E BUGBS BUGBS 27'10'12, SGAT'E 27'13'15, SGAT'E BUGBS BUGBS 27'10'15, SGAT'S 27'13'15, SGAT'S 27'13'15, SGAT'S 27'13'15, SGAT'S 27'13'15, SGAT'S DUGBS BUGBS 27'13'15, SGAT'S DUGBS DUGBS 27'13'15, SGAT'S DUGBS DUG | MARKO 2019/15/2017 201339_10197E M8500 M8841 2019/16/2017 201339_10189F M8500 M8841 2019/16/2017 201339_16/2017 M8500 M8841 2019/16/2017 201339_16/2017 M8500 M8841 2019/16/2017 2019/2017 M8500 M8841 2019/16/2017 2019/2017 M8500 M8841 2019/2018/2017 M8500 M8500 | | | 8685 22 22 22 22 22 22 22 22 22 22 22 22 22 | C1084 STALEMENT AND STATE OF SEAL STATE | B6865 275-25-25-25 B0525 | | | MARIO | | 100 17.107.707.5 12.107.05.8871 100.00 | 8589 25'50'2135'5 27'4'0'1.487" 8583 3 | | Pitediaender, Burger and Volkmann Land Surveyors P.O. Box 154, Stefenbach, 1589. |

| Rhino Oil and Gas Exploration South Africa Ltd | PLAN COMPRISING XX SHEETS OF AREAS FOR AN EXPLORATION RIGHT APPLICATION | The figures defined by the points A1 to A6 and B1 to B10695 | excluding the figures labled EX1 to EX77 | represents 10066.98 square kilometres of land | and according to information supplied by the Chief Surveyor-General include all or part of | 6042 farms in the provinces of Free State and KwaZulu-Natal, | 12 portions of un-surveyed State land in the province of KwaZulu-Natal, and | 5 portions of un-surveyed riverbed in the province of KwaZulu-Natal, | as per the accompanying lists, and for which application is made for a exploration right for petroleum in terms of section 79 of the Wineral and Petroleum Resources Development Act, 2002 (Act No. 28 of 2002). | sheet 42 | Plan prepared in accordance with regulation 2(2) of the Mineral and Petroleum Resources Development Act, 2002 (28 of 2002), | provided that in respect of the requirements of regulation 2(2)(g) servitudes, the registration status of which is not known, are depicted according to information supplied by the Chief Surveyor-General. | PASA reference no. | APPLICANT signature date | PROFESSIONAL AB Straughan date Banistration No. PLAND 5 | . | signature date | CHIEF EXECUTIVE OFFICER, PETROLEUM AGENCY SA, | מאיני בי נמיווי |
|--|--|---|--|---|--|--|---|--|--|---|--|--|--|--|--|--|----------------|---|---|
| | | | | | Point Lathure Location recovery | 87455 28 05 05 05 05 05 05 05 05 05 05 05 05 05 | ### ################################## | 87504 26*21.5.4.2162*5 87505 28*31.5.11.10*5 87505 28*31.3.11.10*5 87507 28*31.3.4122*5 | PERSON ATTILIDENT'S ATTICOMARYSE PERSON ATTILIDENT'S ATTICOMARYS | 87515 28*3136.26275 28*4577.5408°C | D318 H1177.2645 H429.4684C D318 H1177.2645 H429.4684C B320 H119.4445 H429.2477C B321 H119.4445 H429.247C B321 H119.4445 H429.247C B321 H119.4465 H119.4686C | 1923 1924 1925 | BY33 | 1550 25711-1405 1814/21937 1814/2193 | ### ### ### ### ### ### ### ### ### ## | PRSS \$75,000,000,000,000,000,000,000,000,000,0 | | | Date: 26 Sept 2018 |
| | | 12/3/346 | | i | Domittide Point Lettride Constitude | | 7440 28°30°25.5853°3 7441 28°30°25.5448°3 7742 28°30°28,6283°3 7743 28°30°28,6283°3 | ************************************** | 1 | 2F4F16.354FT 87455 2F3071.553FT 2F4F18.3745TE | 1916 3186 31 1917 31 1918 31 1 | 100 | ACCOUNTS CALCAD | ##225941 1942 231902000 241000000 244000000 244000000 2440000000000 | Maria | WELLANDE DENS ZEROLANDES TRANSMISSIONES VERNOLANDES VERNOLANDES ZEROLANDES ZEROLANDES ZEROLANDES VERNOLANDES VERNOLANDES ZEROLANDES | | | Revision: |
| | | Co-ordinate List | | | Section Sect | 0.372 28 0.6 67376 28 0.6 67378 28 | 1975 1975 | 57 87384 28 77 87385 28 71 87385 28 | 11 97388 28.3000,004.004.004.004.004.004.004.004.004. | 3°E 67395 28°30'08.9881°S | 776 B7399 176 B7399 876 B7402 876 B7402 876 B7402 | ITEM_SERVICANOS NUMBER PROPERTION PR | PILD STAND-DOLY JUSTIALGUTY DIES DYPASAMOS STEED DIES DIESTIALUS DIESTIALUS DIES DIESTIALUS DIES DIESTIALUS DIES DIESTIALUS DIESTIALU | 41E 67418 31E 67418 31E 67429 21E 67423 31E 67422 51E 67423 | FIG. 17 STATEMENT STATEM | DISS WENGARYS MENDANCE (DITS NOTACES) MENDANCE (DITS NOTACES) SECURISHED IN INVESTIGATION OF SECURISHED AND SEC | | | Finalizanther Dangs and Vokomann Land Surveyors Po Dan Els Salembooch, 782 1427 1888004 477 12 888108 e-salining@bourvey.coza Sept 2016 er topi581plan complitation Dwg; reg 2.2 plan er topi581.dwg A3 |

| Rhino Oil and Gas Exploration South Africa Ltd | PLAN CONPRISING XX SHETS OF AREAS FOR AN EXPLORATION RIGHT APPLICATION | The figures defined by the points A1 to A6 and B1 to B10895 | excluding the figures labled EX1 to EX77 | represents 10066.96 square kilometres of land | and according to information supplied by the Chief Surveyor-General include all or part of | 6042 farms in the provinces of Free State and KwaZulu-Natal, | 12 portions of un-surveyed State land in the province of KwaZulu-Natal, and | 5 portions of un-surveyed riverbed in the province of KwaZulu-Netal, | as per the accompanying lists, and for which application is made for a exploration right for pertoleum in terms of section 79 of the Mineral and Petroleum Resources Development Act, 2002 (Act No. 28 of 2002). | sheet 43 | Plan prepared in accordance with regulation 2(2) of the Mineral and Petroleum Resources Development Act, 2002 (28 of 2002), | provided that in respect of the requirements of regulation 2(2)(g) servitudes, the registration status of which is not known, are depicted according to information supplied by the Chief Surveyor General. | PASA reference no. | A.PPLIGANT signature date | PROFESSIONAL CE Sept 2018 LAND SURVEYOR WB Straughan date Registration No. PLS0907 | И | signature date | CHIEF EXECUTIVE OFFICER, PETROLEUM AGENCY SA, | |
|--|--|---|--|---|---|---|--|--|--|---|--|--|---|--|--|--|----------------|---|--|
| | 12/3/346 | | | | Labitade Longitude Paint Luthade Longitude | 5 189423645 284452507 8285 RESHADON'S DESYGRADER 5 174484917 ZAWALLANGE RIEG BESSELAUS BESSELAUS 7 187483645 ZAWALLANGE RIEG BESSELAUS BESSELAUS 8 187483641 ZAWALLANGE RIEG BESSELAUS BESSELAUS | 1779 25-54-200-25 1870-25-56 1870 27-25-25-25-25-25-25-25-25-25-25-25-25-25- | 7865 | 2012-06-2015 | | Marco Marc | National Control National Co | 1942-10-10 200-20-20-20-20-20-20-20-20-20-20-20-20- | 25 25 25 25 25 25 25 25 | TATE TATE TATE TATE TATE TATE TATE | | | | Date: 26 Sept 2018 |
| | Co-ordinate List | | | | R Jubibde Langtude Poert Latitude Langtude Foert Latitude Langtude Foert | 87735 | 1774 22 1140857 5 28 154 164 175 187 174 165 175 175 175 175 175 175 175 175 175 17 | 87744 26731.517215 265/01.595/TE 87745 26737.31.13475 26.6935.97027E 87745 26737.31.13475 26.4975.54197E 87747 2673774.24325 38745/35/0157E | ### ### ### ### ### ### ### ### ### ## | 87755 287752.79155 287479.6612°E 87855 87756 287777779.3094°S 287477.8228°E 87818 87777 287277 0.000000000000000000000000000000000 | #172 27-565-500-70 (1972) #173 27-565-500-70 (1972) #174 27-565-500-70 (1972) #175 27-565-500-70 | ### 2550,000.00.00.00.00.00.00.00.00.00.00.00.0 | ATENSAGOS I REVELESSE PATO REVELESSE PATO ATENSAGOS I REVELESSE PATO ATENSAGOS REVELESSE ATENSAGOS I REVELESSE PATO ATENSAGOS REVELESSE ATENSAGOS I REVELESSE BATO ATENSAGOS REVELESSE ATENSAGOS I REVELESSE BATO ATENSAGOS REVELESSE ATENSAGOS I REVELESSE BATO ATENSAGOS REVELESSE | ANTICLACES ANTICLACES DATE | 07785 26°34'44,7348'5' 07786 28°34'39,815,77 07782 28°34'39,815,77 07782 28°34'36,815,73 07792 28°34'31,646,27 07792 28°34'31,646,27 07792 28°34'31,646,27 | 8773 28739221335 8773 2873921335 8773 787472,68513 | | | Tation Dwg: reg 2.2 plan er tcp158.dwg As Revision: |
| | O | | | | | 17.056 17.02.05.02.02.02.02.02.02.02.02.02.02.02.02.02. | 1750 27314-730-7 2744-730-7 2754-730 | 1954 200 | 1550 STRUMBARY STRUMBARY DOES STRUMBARY ST | 8773 287314-88895 2 EMMINISTRE 87655 2 EMBRISTRE 2 EMBRISTRE 87600-86335 8760 | 1979 \$2790.00.440. \$190.00.00.00.00.00.00.00.00.00.00.00.00.0 | 1750 25.00.000.000.000.000.000.000.000.000.00 | 233 2772-2008 2402-2018 2502-2018 2402-2018 2502-2018 | 1200 127121.2017 1200.0014 1200.00 | \$10.05 SERVICENCE \$25.53.2547 \$0.05 SERVICENCE \$27.53.277 \$7.75 | BERL 2015/16/2014 SHENGERON BERL 2017/16/2014 STELLANDEN STELLANDEN | | Finalerder, Burger and Volumenn Land Suneyon Ref. wissAltachillastomithtinnin | 7218864041427218878888 e-mail ind@brauney.co.za \text{Sept 2018 er tcp155\plan compilation} |

| 17/3/3/46 |
|-----------|
| |

| Rhino Oil and Gas Exploration South Africa Ltd | PLAN COMPRISING XX SHEETS OF AREAS FOR AN EXPLORATION RIGHT APPLICATION | The figures defined by the points A1 to A6 and B1 to B10595 | excluding the figures labled EX1 to EX77 | represents 10066.98 square kilometres of land | and according to information supplied by the Chief Surveyor-General include all or part of | 6042 farms in the provinces of Free State and KwaZulu-Natal, | 12 portions of un-surveyed State land in the province of KwaZulu-Natal, and | 5 portions of un-surveyed riverbed in the province of XwaZulu-Natal, | as per the accompanying lists, and for which application is made for a exploration right for petroleum in terms of section 79 of the Mineral and Petroleum Resources Development Act, 2002 (Act No. 28 of 2002). | sheet 45 | Plan prepared in accordance with regulation 2(2) of the Mineral and Petroleum Resources Development Act, 2002 (28 of 2002), | provided that in respect of the requirements of regulation 2(2)(g) servitudes, the registration status of which is not known, are depicted according to information supplied by the Chief Surveyor-General. | PASA reference no. | APPLICANT signature date | PROFESSIONAL AND SURVEYOR MB Straughan date Registration No. PLAND ASSOCIATION NO. PLAND | | signature | SUTIVE OFFICER, PETROLEUM | CAPE TOWN |
|--|---|---|--|---|---|---|--|--|--|--|---|---|--|--|--|--|-----------|---------------------------|--|
| | | 12/3/346 | | | Lorreflads Peier Lorginus | 576 28°36'00.4748°3 577 28°36'00.9963°3 578 28°36'00.9963°3 | ### 17.00 10 10 10 10 10 10 10 | 584 28°36'06.4379'7 585 28°36'05,3321' 586 28°36'05,4089'7 587 28°36'05,7943'7 | ### #### ########################### | 26-407-1132-12 88595 28-35-00-2005 28-4135-5937-1 26-407-1133-12 88597 28-35-00-2017-1 26-407-1133-12 88597 28-35-00-2017-1 | 98 2873C10,7209°3 500 2873C11,3676°5 501 2873C12,0471°5 502 2873C12,273C9°5 503 2873C12,2356°5 504 2873C12,2368°5 504 2873C12,2368°5 | PASTURATION BARRO PASTURATOR PASTURATOR | 112 28°36'12.5085'5 113 28°36'13.0864"5 114 28°36'14.0385'5 115 28°36'14.3385'5 116 28°36'14.3361"5 | ### 1971.00.00.00.00.00.00.00.00.00.00.00.00.00 | | ### 1786 WASH ### 1786 ### | | | Date: 26 Sept 2018 |
| | | 12/; | | | Act Labous Lorgitude Role Labous | 456 20 20 20 20 20 20 20 20 20 20 20 20 20 | 28'40'34,0752"E 28'40'34,5351"E 28'40'34,7327E 28'40'35,1712"E | 64. 26.755.33319*5 28.403.6236*5 855.04 28.753.3340*5 56. 26.755.334,885*7 28.403.750*7 88.50.2 28.753.23428 46. 28.753.34,885*7 28.403.31,205*7 88.50.2 28.753.2431 46. 28.753.4,885*7 28.403.31,205*7 88.50.2 28.753.2,201.201 46. 28.753.4,885*7 28.403.31,205*7 88.50.2 28.533.2,201.201 | 26'40'37'2161"E 26'40'37'35'2"E 26'40'37'5'39'E 26'40'38'05'37'E 28'40'38'05'32'E 28'40'38'09'2"E | 473 28°35′15.4215′3 28°40′39.3501°E 88535 28°35′15.4340°S 475 28°35′15.7215′35′19.4340°S 88537 28°35′16.4346°S 477 28°35′16.4345′S 28°40′39.2026°E 88537 28°35′16.4346°S 58°37 28°35′16.4346°S 58°37′16.4346°S 58°37°16.4346°S 58°37°16°16°S 58°37°16°57°16°57°16°57°16°57°16°57°16°57°16°57°16°57°16°57°16°57°16°57°16°57°16°57°16°57°16°57°16°57°16°57°16°57°16°57°16°16°57°16°16°57°16°16°16°16°16°16°16°16°16°16°16°16°16° | 17 20 20 20 20 20 20 20 2 | 1865 25515.0456.7 | 100 200 | 19 10 10 10 10 10 10 10 | 0. TRANSLOCK STATES OF THE STA | 11 REVELLANT SEUVICIPE 1857 SEUVICIPE 185 | | | 2 plan ar top158.dwg A3 Revision: |
| | | Co-ordinate List | | | | 68.77 29-24-0-0.010 28-24-0-0.01 68.77 29-24-0-0.01 68.77 29-24-0-0.01 28-24-0-0.01 68.77 29-24-0-0.01 28-24-0-0.01 68.77 29-24-0-0.01 28-24-0-0.01 68.77 29-24-0-0.01 28-24-0-0.01 68.77 29-24-0-0.01 28-24-0-0.01 68.77 29-24-0-0.01 | 4200 257-240.045 257-240 | SECTION SECT | REST TOTALISM'S REVENUES REST STREET, REAL STREET, REAL STREET, REAL STREET, REVENUES STREET, REAL STREET, R | MINISTER MANUAL MANUAL MANUAL | REGIN STEPLANDY STEPLANDY REGIN STEPLANDY STEPLANDY | ## # # # # # # # # # # # # # # # # # | March Marc | Column C | MAIN 274715-240-7 17771-240-7 1875 27470-220-7 18740-240-7 | MADA 277-272-277-277-277-277-277-277-277-277 | | | Frincheender, Burger and Volkmann Land Surveyors PO Der 15, Selenbach, 1519. 1-27 21 3854004 1-27 21 6876168 e-mail hol@Shapurey.co.as Sept. 2018 er top1681plan compilation Dwg: reg 2.2 plan er t |

| Rhino Oil and Gas Exploration South Africa Ltd | PLAN COMPRISING XX SHEETS OF AREAS FOR AN EXPLORATION RIGHT APPLICATION | The figures defined by the points A1 to A6 and B1 to B10695 | excluding the figures labled EX1 to EX77 | represents 10066.98 square kilometres of land | and according to information supplied by the Chief Surveyor-General include all or part of | 6042 farms in the provinces of Free State and KwaZulu-Natal, | 12 portions of un-surveyed State land in the province of KwaZulu-Natal, and | 5 portions of un-surveyed riverbed in the province of XwaZulu-Watal, | as per the accompanying lists, and for which application is made for a exploration right for petroleum in terms of section 79 of the Wineral and Petroleum Resources Development Act, 2002 (Act No. 28 of 2002). | sheet 46 | Plan prepared in accordance with regulation 2(2) of the Mineral and Petroleum Resources Development Act, 2002 (28 of 2002), | provided that in respect of the requirements of regulation 2(2)(g) servitudes, the registration status of which is not known, are depicted according to information supplied by the Chief Surveyor-General. | PASA reference no. | APPLICANT signature date | PROFESSIONAL LAND SURVEYOR WB Straughan date Registration No. PLS0907 | | signature date | CHIEF EXECUTIVE OFFICER, PETROLEUM AGENCY SA, | CAPE TOWN |
|--|---|---|--|---|---|--|--|--|---|---|--|---|--|---|--|--|----------------|---|--|
| | | 346 | | | Point Latitude Longitude | A.CAGNETE REPORT SERVENTS OF THE SERVENTS OF T | 2.2247 | 201222234676 18844 20195211455 20195512556 201922223000000 18844 201952242317 2019551447 20192202000000 20195232423 20195514476 | D8948 238 B6949 238 B6955 238 B6955 238 B8955 | 0.36457 88554 28-4078,39078 20071,05577 2.16507 88555 28-4078,39147 270071,07777 2.16507 88557 28-4078,39147 270071,07777 | THE STREET SHAPE AND ADDRESS OF THE STREET SHAPE ADDRESS OF THE STREET SHAPE AND ADDRESS OF THE STREET SHAPE A | The control of the | 28-00-10-10-10-10-10-10-10-10-10-10-10-10- | 88978 88978 88980 88981 88982 88982 | 2005.04.00 2005.00.00 200 | 111-627-1231 18952 211-641-1375 212-64-1351 171-627-644-1351 171-627-644-1361 | | | Date: 26 Sept 2018 |
| | | 12/3/346 | | | Langitude Point Latitude Jan | 28-57-11,7903"E 84875 28-52-14,1330"E 84876 28-52-19,1603"E 84878 | ABSTOLATION BESSES ABSTOLATE ABSTOLATION ABSTOLA | 2075.22.1.1.001.12.05 BRBH 32.14.04.172.25 SRS-27.1.12.05 BRBH 32.14.04.12.05 SRS-275.72 SRS-275.73 | BRSSS 28*44/0.1135*3 BRSSS 28*44/0.1135*3 RATIO 26*44/95.2134*3 RESS 28*44/94.214*3 BRSS 28*44/34.1745*3 BRSS 28*44/34.1745*3 | B8895 28'42'50.1655'5 B8696 28'42'50.1655'5 | | 2,525 | 125720,76872 18912 284037,54515 28545 126720,53772 18913 284048,37073 28545 126720,546972 18914 284048,27283 28545 126720,545872 18916 28405,4775 28545 | 0.00000000000000000000000000000000000 | | APSTSALOUTE 88832 ATSPDALALUS ATSPDALACUS ATSPDA | | | Revision: |
| | | Co-ordinate List | | | Lengtude Point Labrade Lengtude Print Lattude | | 28*46*19.59979*3 28*46*20.1925*3 28*46*20.1925*3 27*44*30.593*75 | 26'45'30.3626'5 28'45'29.1506'5 28'45'27.57.28'5 | 28'45'75 6665'75 28'45'75 6665'75 28'45'75 6665'75 28'45'75 6805'75 28'45'75,89'75 28'45'75,89'75 28'45'75,89'75 28'45'75,89'75 28'45'75,89'75 | 28*624.57775 28*6224.3723*5 28*4524.0070*5 | 28*45*11.75.3*5 28*45*21.7732*3 28*45*21.7732*3 28*45*21.045*3 28*45*19*4533*3 | Beach 2779,02.507 2017,02.507 5017,02. | BRAT SETTAMBER BRAT SETTAMBER SE | MAINT STREAMSONS MAY STATEMENT MAY STREAMSONS MAY MAY STREAMSONS MAY STREAMSONS MAY MAY STREAMSONS MAY MAY MAY STREAMSONS MAY | 1868 NEW 22755 NEW 24044, CORP. BRIGH MEN 2512, CORP. BRIGH NEW 2512, CORP. BRIGH NEW 2512, CORP. 1868 NEW 2512, CORP. NEW 2512, CORP. NEW 2512, CORP. NEW 2512, CORP. 1868 NEW 2512, CORP. NEW 2512, CORP. NEW 2512, CORP. NEW 2512, CORP. 1869 NEW 2512, CORP. NEW 2512, CORP. NEW 2512, CORP. NEW 2512, CORP. 1869 NEW 2512, CORP. NEW 2512, CORP. NEW 2512, CORP. 1869 NEW 2512, CORP. NEW 2512, CORP. NEW 2512, CORP. 1869 NEW 2512, CORP. NEW 2512, CORP. NEW 2512, CORP. 1869 NEW 2512, CORP. NEW 2512, CORP. NEW 2512, CORP. 1869 NEW 2512, CORP. NEW 2512, CORP. NEW 2512, CORP. 1869 NEW 2512, CORP. NEW 2512, CORP. NEW 2512, CORP. 1869 NEW 2512, CORP. NEW 2512, CORP. NEW 2512, CORP. 1869 NEW 2512, CORP. NEW 2512, CORP. NEW 2512, CORP. 1869 NEW 2512, CORP. NEW 2512, CORP. NEW 2512, CORP. 1869 NEW 2512, CORP. NEW 2512, CORP. NEW 2512, CORP. 1869 NEW 2512, CORP. NEW 2512, CORP. NEW 2512, CORP. 1869 NEW 2512, CORP. NEW 2512, CORP. 1860 NE | 1800 TRYPT CASTS 24CT2165T | | | Find annotes, Burger and Volkmann Land Surveyors Ref: wgg84; leadfiles togn(+mino)en-stree ### 1985 Find annotes Find ann |

| Rhino Oil and Gas Exploration South Africa Ltd | PLAN COMPRISING XX SHEETS OF AREAS FOR AN EXPLORATION RIGHT APPLICATION | The figures defined by the points A1 to A6 and B1 to B10695 | excluding the figures labled EX1 to EX77 | represents 10066.98 square kilometres of land | and according to information supplied by the Chief Surveyor-General include all or part of | 6042 farms in the provinces of Free State and KwaZulu-Natal, | 12 portions of un-surveyed State land in the province of KwaZulu-Natal, and | 5 portions of un-surveyed riverbed in the province of KwaZulu-Natal, | as per the eccompanying lists, and for which application is made for a exploration right for petroleum in terms of section 79 of the Wineral and Petroleum Resources Development Act, 2002 (Act No. 28 of 2002). | sheet 47 | Plan prepared in accordance with regulation 2(2) of the Mineral and Petroleum Resources Development Act, 2002 (28 of 2002), | provided that in respect of the requirements of regulation 2(2)(g) servitudes, the registration status of which is not known, are depicted according to information supplied by the Chief Surveyor-General. | PASA reference no | APPLICANT signature date | 65 | Hegistration No. PLS0907 | signature date | CHIEF EXECUTIVE OFFICER, PETROLEUM AGENCY SA, |
|--|---|---|--|---|--|--|---|--|--|-----------------------|--|---|---|--|--|---|----------------|--|
| | | | | | Polot Laikude Langhude | 89256 89256 89257 | 89229 25-4(4),494-7, 22-9(4),414-7 89301 27-4(5),27(957 28-9(4),02),17 89301 27-4(5),27(757 28-9(4),62),17 89302 28-4(9),62,57 28-9(4),630,17 | 8930 R 89 | 1500 24 COLORIO 24755199947 18310 248401915 2485519475 24857575 2485519475 2485519475 2485519475 2485519475 2485519475 2485519475 2485519475 2485519475 2485519475 2485519475 2485519475 2485519475 2485519475 2485519475 248575 2485519475 2485519475 248575 24855195 24855195 24 | 89315 89316 | 89317 2 89318 2 89315 2 89321 2 89321 2 | 19333 28-4615,4525 5 19324 26-4616,4355 7 19325 26-4616,4355 7 19325 27-4616,435 7 19327 27-4616,598 7 19329 | 1833. 78-4722.6.1875 28-554-733374 18332 28-46723.64467 28-75545.702174 18332 28-46723.64467 28-75545.802874 18333 28-4722.402175 28-5545.802874 18333 28-4723.403175 28-5545.202874 | HERMA ENTAGENCY SECULOGY 18530 ZPUCZZARTY SETSCHALOGY 18530 ZPUCZZARTY SETSCHALOGY 18530 ZPUCZZARTY SETSCHALOGY 18530 ZPUCZZARTY SETSCHALOGY 18534 ZPUC | 1895 2 20-44 20-55 | H8360 25'4477.31207 21'55'51.4170" | | Date: 26 Sept 2018 |
| | 12/3/346 | 040/0/3 | | | Port Latitude lengthude | 2 2657744381 18338 284216,1323 285691,50595 285773,28077 18328 284216,5347 285961,53637 2 285773,161397 18228 284219,66067 2859618,184877 2 285773,61397 18228 284219,66067 2859618,184877 | 2 | 28 TYPE AND A THE AND A TH | SECTIONALY BRIGH SECULTABLY STREETSHIFE | 89255 28'44'07.5598"S | 1 20'50'20'50' 18'40'10'00' 18'50'10'00' 18'50'20'00' 18'5 | 9206. 25.4447.7764789 9206. 25.4447.776478 9206. 27.45.01.56/0°S 93267. 28.45.94.6500°S 93268. 28.45.94.6600°S 93269. 28.45.94.764478 93270. 28.45.94.764478 | 89272 2E/45/14,1735/5 89272 2E/45/14,2876/5 89274 2E/45/22,4996/5 89274 2E/45/22,4996/5 89275 2E/45/25,955275 | Acceptance May Acceptance | 17546.2387 1828. 1859. 1859.05.0487 18759.15447 18754.2387 18754.2387 18759.1547 | 89200 28746701,094475 89291 28746701,097475 89294 28746701,058975 89294 28746701,058975 | | Revision: |
| | Co-ordinate List | | | | Pearl Labbudg Labbudg Pearl Labbudg Pe | THE COLUMN THE | 1800 24°444,695° 27°54,649° 28°04 28°44,845° 28°44,845° 28°54,845° | 1990 2004 (1992) 2004 (1 | 89189 28 89190 28 89191 28 88192 28 89192 28 89192 28 89192 28 | 89195 281 | 1900.01 1900.02 1900.00 1900 | FROM STREAMSLAND STREAMSPORT ROOM FROM STREAMS ROOM REGISTRES RETPALATOR ROOM RECORD | SEGIST SECURITY SECURITY | 89216 28*4206,71175 89217 28*1206,606175 89213 28*2210,008,475 89221 28*2210,2565275 89221 28*4210,2565275 | 89224 27-4211,105875 89224 27-4211,50595 89235 27-4212,27007 89235 27-4212,27007 89235 27-4212,76935 89235 27-4212,76935 89235 27-4212,76935 | 89230 28-4213.737575 89232 28-4215.1170 ² 89233 28-4715.7425 ² 89234 28-4215.9224 ² | | PRocleander, Burger and Voleman Land Sunejurs Ref: wgs54(cdffies togstribo)co-shore 1-27.2 669400 H-27.2 1887618 emsirho@fwsunejus.an Sept. 2016 er top158/plan coopilation Deg: reg 2.2 plan ar top158 dag A3 |

| | _ | _ | | | | | | | | | | | | | | | | | |
|--|---|---|--|---|---|---|---|--|---|--|--|---|--|---|---|--|----------------|---|--|
| Rhino Oil and Gas Exploration South Africa Ltd | PLAN COMPRISING XX SHEETS OF AREAS FOR AN EXPLORATION RIGHT APPLICATION | The figures defined by the points A1 to A6 and B1 to B10695 | excluding the figures labled EX1 to EX77 | represents 10066.98 square kilometres of Land | and according to information supplied by the Chief Surveyor-General include all or part of | 6042 farms in the provinces of Free State and KwaZulu-Natal, | 12 portions of un-surveyed State land in the province of KwaZulu-Natal, and | 5 portions of un-surveyed riverbed in the province of KwaZulu-Natal, | as per the accompanying lists, and for which application is made for a exploration right for perroleum in terms of section 79 of the Wineral and Petroleum Resources Development Act, 2002 (Act No. 28 of 2002). | sheet 48 | Plan prepared in accordance with regulation 2(2) of the Mineral and Petroleum Resources Development Act, 2002 (28 of 2002), | provided that in respect of the requirements of regulation 2(2)(g) servitudes, the registration status of which is not known, are depicted according to information supplied by the Chief Surveyor-General. | PASA reference no | APPLICANT signature date | PROFESSIONAL LAND SURVEYOR MB Straughan date Registration No. PLS0907 | | signature date | CHIEF EXECUTIVE OFFICER, PETROLEUM AGENCY SA, | |
| | | | | | | 37.5 | 3.40.5 | 1.56 | 52-2 03-6 557-6 447-6 | 3,656 | 2007 2007 2007 2007 2007 2007 2007 2007 | 3.586 3.586 3.586 3.586 3.586 3.586 | 122 | 2016 2016 2017 2016 | 3.741 3.725 3.725 3.725 3.725 3.725 3.725 | 237E | | | Ş |
| | | | | | | 2 25'49'24,50441'5 25'56'29'3 2 25'49'24,509'5 25'56'25'7 2 25'56'24'54'56'5 | 28*4924,674275 28*5624.99 28*4924,684175 28*5628.49 28*4924,778475 28*5628.41 | 2 26 49 24 40 24 25 25 25 25 25 25 25 25 25 25 25 25 25 | 26'49'30,629'5'5' 28'49'31,5395'5' 28'49'34,535'3'5' 28'49'34,3351'5' 28'49'34,3351'5' | 4 28*49*37.1979*5 28*56*36.78 5 28*49*37.9755*5 28*56*36.78 | 6 28*0982367°5 28*56738 8 28*982315°5 28*56788 0 28*983315°5 28*567123 0 28*9823315°5 28*567123 0 28*9823315°5 28*567123 0 28*9823315°5 28*567123 0 28*9825813°5 28*567123 | 2 26-92,07412 2 25-64-23 2 26-97,077 2 25-64-23 2 26-97,029 2 25-64-23 2 26-97,029 2 25-69-23 2 26 | 2 274941,1855 2 215655. 2 274941,1855 2 215655. 3 274941,4555 2 215656. 4 284941,5855 2 215656. | 2 | 1 | 1 28/49/41.241/2 28/5/52.4 28/49/41.2523/9 28/5/5/20.1 4 28/49/41.2523/9 28/5/5/20.1 | | | Date: 26 Sept 2018 |
| | 3/6 | 5 | | | | 72.2191'E B965 73.2504'E B965 734.5183'E B965 | 135.58431E 8965 137.12541E 8965 138.25757E 8966 | 28*55*41.3683*T. B9663 28*55*42.1586*Y. B9664 28*55*42.1048*Y. B9665 28*55*44.2730*Y. B9665 | 245,7290°E 8966 547,7090°E 8966 542,3690°E 8968 552,257°E 8967 552,7686°E 8967 552,4452°E 8967 | 28.55.55.37.48"E 1967 | 28*55'50,7254"E 8967 28*55'03,820"E 8967 28*55'03,820"E 8967 28*55'03,825'E 8968 28*55'03,825'8 8968 38*55'03,825'8 8968 | 2015-12-10-17-18-18-18-18-18-18-18-18-18-18-18-18-18- | 28.56.17.75.27°E 8969 | 26.56 19.323° E 8569 26.56.19.322° E 8569 26.56.19.322° E 8569 26.56.19.323° E 850 26.56.19.361° E 850 26.56.19.361° E 850 | 25.5 N. 15.2 N | 615,2314'E 8071 617,1480'E 8971 619,2848'E 8071 | | ŀ | Da |
| | 10/3/3/6 | 70/7 | | | | 49703,1728°S 28°S: 49703,0629°S 28°S: 49704,4883°S 28°S: | 49'04,7797'5 28'5' 49'05,7334'5 28'5' 49'06,478'5 28'5' | 49'07,8628''S 28''S 49'08,8289''S 28''S 49'09,9500''S 28''S 48'10,9487''S 28''S | 150 22 151 150 27 275 155 255 155 255 | 4914.03655 28.5 4914.03475 28°5 | 4913,781375 3875 4913,781375 2875 4912,16875 2875 4912,085675 2875 4912,085675 2875 4911,246975 2875 | 4911.159075 2875 4970.292775 2875 4970.292775 2875 4970.292775 2875 4970.292775 2875 4970.292775 2875 4970.292775 2875 4970.292775 2875 4970.292775 2875 4970.292775 2875 4970.292775 2875 | 749'16.7074'5 28'5 | 49 (A17,07,10) | 4972,83957 2655 4972,73957 2655 4972,73957 2655 4972,53957 2655 4975,33957 2855 4975,33957 2855 | MATS.118675 2875 MATS.118375 2875 MATS.118375 2875 | | | i |
| | | | | | | 13"E B9595 28 11"E 85596 28 12"E 85597 28 | | P R 2 2 2 2 2 | 2 2 2 2 2 2 2 2 | 13.E 89614 28 | 5567E 896136 238 9927E 89613 238 9937E 89613 238 607E 89623 238 647E 89623 238 | 57.5 89623 28 87.6 8.6 8.6 8.6 8.6 8.6 8.6 8.6 8.6 8.6 8 | 95°E 88632 28 32°E 88633 28 | 54.1. 1895.5. 20 56.1. 1895.3. 20 59.1. 1895.3. 20 30.1. 1895.3. 20 51.1. 1895.3 | 24.0 00000 23 000000 23 00000 23 00000 23 00000 23 00000 23 00000 23 00000 23 000000 23 00000 23 00000 23 00000 23 00000 23 00000 23 00000 23 000000 23 000000 23 00000 23 00000 23 00000 23 00000 23 00000 23 00000 23 000000 23 00000 23 00000 23 00000 23 00000 23 00000 23 00000 23 000000 23 00000 23 00000 23 00000 23 00000 23 00000 23 00000 23 000000 23 00000 23 00000 23 00000 23 00000 23 00000 23 00000 23 000000 23 00000 23 00000 23 00000 23 00000 23 00000 23 00000 23 000000 23 00000 23 00000 23 00000 23 00000 23 00000 23 00000 23 000000 23 00000 23 00000 23 00000 23 00000 23 00000 23 00000 23 000000 23 00000 23 00000 23 00000 23 00000 23 00000 23 00000 23 000000 23 00000 23 00000 23 00000 23 00000 23 00000 23 00000 23 000000 23 00000 23 00000 23 00000 23 00000 23 00000 23 00000 23 000000 23 00000 23 00000 23 00000 23 00000 23 00000 23 00000 23 000000 23 00000 23 00000 23 00000 23 00000 23 00000 23 00000 23 000000 23 00000 23 00000 23 00000 23 00000 23 00000 23 00000 23 000000 23 00000 23 00000 23 00000 23 00000 23 00000 23 00000 23 000000 23 00000 23 00000 23 00000 23 00000 23 00000 23 00000 23 000000 23 00000 23 00000 23 00000 23 00000 23 00000 23 00000 23 0000000 23 000000 23 000000 23 0000000 23 00000000 | 61.E 89653 28 40.E 89653 28 44.E 89653 28 | | | Revision: |
| | | | | | , | 779°5 28°55'526 210 234°5 28°55'57.261 227°5 28°55'57.261 | 23.4% 28.5% 59.2% 23.4% 24.5% 28.5% 00.2% 28.5% 00.7% 28.5% 00.7% 28.5% 00.7% 28.5% 00.7% 28.5% 00.0% | 258*5 26*36*02.025*1* 258*5 26*36*04.0405** 718*5 28*36*04.0407** 776*3 28*36*04.0407** | 857-5 287-874-4-6889-6 817-5 287-800.2418-6 883-5 287-800.2418-6 1007-5 287-800.24518-6 1007-5 287-800.24518-6 | 960°S 28°SS'SK.870 960°S 28°SS'SK.870 902°S 28°SS'SK.490 | 586°5 24°55°51.836 \$28°5 24°55°51.836 \$18°5 24°55°54.469 \$18°5 24°55°49.3866 \$18°5 24°55°49.3866 \$18°5 38°55°49.3866 \$18°5 38°55°49.3866 \$18°5 38°55°49.3866 | 811'S 28'TS'46.41 981'S 28'TS'46.67 588'S 28'TS'44.60 998'S 28'TS'44.67 38'S 28'TS'44.07 38'S 28'TS'42.40 58'TS 28'TS'42.40 58'TS 28'TS'42.40 58'TS 28'TS'42.40 | 984"S 28"55"35.56 453"S 28"55"37.155 823."S 28"55"35,988 | 410°5 2.05.39.4.5. 410°5 2.05.39.4.6. 219°5 2.05.29.1.6. 219°5 2.05.29.1.6. 210°5 2.05.29.39. 210°5 2.05.39. | 2015 2 22 22 41 9027 22 25 27 26 41 9027 22 25 27 26 42 911 2 26 25 26 20 811 2 26 25 26 20 811 2 26 25 26 20 811 2 26 25 26 26 811 2 26 26 26 812 2 26 26 26 812 2 26 26 26 813 2 26 26 26 814 2 26 26 26 815 2 26 26 26 816 2 26 26 26 816 2 26 26 26 816 2 | 7.517.673, 7.537 1.637.673, 7.837 1.637.673, 7.837 61.17873, 7.511 | | ŀ | |
| | | | | | | pirit Lauleud 9535 28*4875.9 9536 28*4876.9 9537 28*4877.7 | 9539 2814878.0 9530 2814878.4 9540 2814879.2 9541 2814870.1 | 5544 28"48"31.3598"5 9544 28"48"31.3759"5 9545 28"48"32.4718"5 9545 28"48"32.4718"5 | 9547 2E-4873,038775 9548 2E-4873,73375 9590 2E-48735,331775 9550 2E-48735,328375 9551 2E-48735,730075 9952 2E-48736,73075 | 9554 28*4834.3 9555 28*4833.9 | 5556 28-4873.3 5557 28-4873.0 5559 28-4873.0 5560 28-4873.0 5561 38-4873.0 5561 38-4873.0 | 9563 25 4874.7 9564 26 4875.7 9565 27 4878.5 9567 26 4873.8 9569 26 4873.8 9569 26 4873.8 | 9572 26'46'47.1 9573 26'48'48.0 9574 26'48'48,9 | 20-73 | 9556. 28*48'50'38'50'50'50'50'50'50'50'50'50'50'50'50'50' | 2592 25 4503 25 4500 2 | | | r tcp158.dwg |
| | <u> </u> | 16 12 12 | | | | 28'56'56.58.5737'E 28'56'56.58.57.766'E 28'56'57.3746'E | 8'56'57.5931'E 8'56'56.6364'E 8'36'35.8495'E | #7653,4096*E #7653,4543*E #7650,9203*E | 2.5647.6864°E 12.5646.7210°E 15.5644.731°E 15.5643.7590°E 15.5643.7590°E 15.5640.3738°E | F7636.4994°E | E5633.0460°C E5633.0460°C E5633.088°C E75633.888°C E75633.888°C E75633.888°C E75633.888°C | 2.55.26.050°E 2.55.2 | 875/13.0026°E 875/13.0020°E | ### 5612.5437 C | ## 55503.0450* ## 5503.0430* ## 5509.446* ## 5559.2260* ## 5559.2260* ## 5559.2260* ## 5550.0440* ## 5550.0440* | 122262361 11236221 11336231 | | | Dwg: reg 2.2 plan er tcp158.dwg A3 |
| | tai Lateuipa o | | | | | 28'48'14,6851"5 28'48'15.17'4"5 28'48'15.1486"5 | 28'48'18.2091"5 28'48'20.3488"5 28'48'21.0012"5 | 26'48'31.0780'5 26'48'30,4889'5 26'48'39,4857'5 26'48'39'8557'5 | 26'44'18.8405'5 28'48'18.950'15' 28'48'18.950'15' 28'48'19.1918'5 28'48'19.1918'5 28'48'19.1918'5 | 28-46-19,7248-5 28-48/20,7121-5 | 28*48*20.7843*3 28*48*21.1733*3 28*48*21.4438*3 28*48*22.3514*3 28*48*22.7511*3 | 28'48'23,1627'3 28'48'22,3798'3 28'48'22,3907'3 28'48'20,7388'3 28'48'20,7388'3 28'48'20,5188'3 28'48'20,5187'3 | 28'48'19.766"5 28'48'19.7174"5 | 28*48*17,788*1°S 28*48*17,698°S 28*48*17,698°S 28*48*17,7011°S 28*48*18,705°S 28*48*18*18*18*18*18*18*18*18*18*18*18*18*18 | 28'48'18,1931'S 28'48'18,4481'S 28'48'18,642'S 28'48'19,28'6'S 28'48'19,28'6'S 28'48'19,28'6'S 28'48'19,28'6'S | 25'45'3,40'3'5 25'45'3,200'5 25'45'3,308'5 26'45'3,308'5 | | | |
| | Ç | 3 | | | | 440°E 89475 955°E 89476 891°E 89477 | 995'E 89479 415'E 89480 415'E 89480 | 147°C 89483 082°E 89484 660°E 89485 944°E 89485 | 633°E 89467 633°E 89485 220°E 89489 990°E 89491 136°E 89491 | 120°E 89495 | 237° 19496 237° 19497 683° 1999 193° 19500 005° 19501 | 19503 | 1991°E B9512 622°E B9513 776°E B9514 | 933"E 89516 933"E 89517 905"E 89517 905"E 89521 933"E 89520 | 1564°C 68523 13A°C 68525 13A°C 68525 13A°C 68526 1333°C 68527 1067°C 89529 1067°C 89529 | MAY'E 08531 MOTE 08532 MSSTG 08534 MSSTG 08534 | | | gm\rhino\on-s Slan compilat |
| | | | | | | de Longitudo 2729°S 26°SG'15,040°E 1255°S 28°SG'14,0855°E 1253°S 28°SG'13,6891°E | 5435°S 26°56°12.0 5769°S 28°56°12.0 5250°S 28°56°12.0 | 6614"5 28"56"95.0 9726"5 28"56"95.0 8648"5 28"56"95.0 6792"5 28"56"98.5 | 2863'5 20'56'11.3 4961'5 28'56'14.5 7737'5 28'56'14.5 8719'5 28'56'16.9 228'5 28'56'18.8 228'5 28'56'18.8 | 1605 25521. 16375 287521.3 82547 3875673.5 | 6414"5 28"56"21, 6414"5 28"56"31, 5057"5 28"56"31, 5057"5 28"56"31, 5057"5 28"56"38, 5057"5 28"56"38, 5057"5 28"56"38, | 55475 2875645. 254475 2875646. 35747 2875649. 35375 2875649. 25377 2875524. | 4519°S 28°S6°SS. 5833°S 28°S6°SS. 7339°S 28°S6°SS. | 285387 58937 285538 58477 74177 74177 285558 44077 285558 53077 285538 | 24677 267572 24677 2675555 97837 267555 97837 267555 63067 267554 48307 267554 36257 267553 | 43073 287572, 38775 287678, 38575 28758, 07957 2875/58. | | | 84\cadfiles\o |
| | | | | | | Point Latitude Langitude | 99418 25-4725 89419 28-4725 89420 28-4728 89421 28-4728 | 89423 28*4730 89424 28*4731 89425 28*4733 89425 28*4733 | 88427 2814739 88428 2814736 88430 2814736 89431 2814736 89431 2814739 | 89433 28*4742 89436 28*4742 | 89430 25'47'45 89433 25'47'45 89433 25'47'45 89440 26'47'49 89441 26'47'49 | 89443 2814753 89444 2814753 89446 2814753 89446 2814753 89447 2814753 89449 2814753 | 89453 28*47*59 89453 28*47*58 89454 28*47*59 | 89456 28*48*03 89459 28*48*03 8959 28*48 8959 28*48 8959 28*48 8959 28*48 895 | 99463 23-42'09 89465 28'48'10 89465 28'48'10 19465 28'48'10 19469 28'48'13 19470 78'48'13 | 89471 284613 89472 284813 89474 284813 | | Sign | Ref: Wgs |
| | | | | | | Lars602.972°E 28°S602.9728°E 28°S602.9725°E | 28"56"05.378"E 28"56"05.378"E 28"56"05.778"E | 28"56"08.7394"E 28"56"13.7976"E 28"56"13.7976"E | 28*56*17,30811*T 28*56*19,0028*E 28*56*26,1647*E 28*56*25,5645*E | 28.56.28.6307°E | 28'56'31,0081'F 28'56'31,798'E 28'56'34,659'E 28'56'34,658'E 28'56'34,888'F 38'56'34,888'F | 24'56'36.5523"T 24'56'36.5523"T 24'56'36.5036"T 24'56'39.8335"T 24'56'39.8335"T 24'56'39.8335"T 24'56'39.8335"T 24'56'39.8335"T | 2875642,5036°E 2875642,5036°E 2875641,2039°E | 28*5678.4220* 28*5678.4320* 28*5678.4300* 28*5678.43000* 28*5678.43000* 28*5678.43000* | 28*5670.4376* 28*5670.5837° 28*5672.8337° 28*5672.63537° 28*5672.6418° 28*5672.6418° 28*5672.6418° 28*5672.6418° | 28'56'13,5881'E | | ann Land Survey | sch, 7599, mall into@fbvsurvey |
| | | | | | | 5 28'46'32.0568'S 6 26'46'32.8480'S 7 28'46'33.879.1°S | 8 28-46'34.8533"5 19 28'46'35.8107"5 0 28'46'38.9109"5 1 28'46'38.4030"5 | 3 284640433675 3 284640433675 3 284641,695075 5 284644,509175 6 284644,509175 | 77 28*E45,424*5 28 28*46*45,3840*5 10 28*46*45,4932*5 11 28*46*45,060*5 2 28*46*49,060*5 2 28*46*49,060*5 | 73 ZB-46/SL.6175°S 74 ZB-46/SL.6175°S 5 ZB-46/SZ.3102°S | 77 28*46'54,0918"3 78 18*46'55,1578'5 79 18*46'55,158'78'5 18*46'55,158'78'5 1 18*46'52,158'78'5 7 78*46'58,380'99'5 7 78*46'58,380'99'5 7 78*46'58,380'99'5 | | 22 2E4715.7285'S | 56 22 4775,286273 57 25 4775,286273 58 28 4775,586373 59 28 4775,586373 60 26 4775,586373 71 28 4475,788373 | 26'47'14,5466'1 30 26'47'14,5466'1 30 26'47'14,5466'1 30 26'47'14,5466'1 30 26'47'14,5466'1 30 26'47'14,5466'1 30 26'47'14,5466'1 30 26'47'14,5466'1 | 11 284712.5117- 12 28-773.61807- 13 28-7716.6657- 14 28-7718.552775 | | Burner and Volkm | Processor of the proces |
| | | | | | | Point B935 B935 | 8935 8936 8936 | 8936 8936 8936 8936 | 2593 1693 1693 1693 1693 1693 1693 1693 16 | 8537 | 8532 8532 8532 8533 8533 8533 8533 8533 | 8531 8531 8531 8531 8531 8531 8531 8531 | | 8939 8939 8939 8949 8949 | 1768 1768 1768 1768 1768 1768 | 8841 8841 8841 8841 | | Friedlaender | +27 21 BBB400 |

| Rhino Oil and Gas Exploration South Africa Ltd PLAN COMPENSATION VY CHEFFE OF ANDERS CODE AN ENGINEERS | TCAN CUMPRISING AA SHEELS UF AREAG FUK AN EXFLUKALIUN RIGHT APPLICATION | The figures defined by the points A1 to A6 and B1 to B10695 | excluding the figures labled EX1 to EX77 | represents 10066.98 square Kilometres of land | and according to information supplied by the Chief Surveyor-General include all or part of | 6042 farms in the provinces of Free State and KwaZulu-Natal, KwaZulu-Natal, | 12 portions of un-surveyed State land in the province of asymmetric (waZulu-Natal, and asymmetric (waZulu-Natal, and control of asymmetric (waZulu-Natal, and | Transor 5 portions of un-surveyed riverbed in the province of misser. KwaZulu-Natal, Transor. | as per the accompanying lists, and for which application is narranser. as per the accompanying lists, and for which application is narranser. as per the accompanying lists, and for which application is narranser. Bection 79 of the Mineral and Petroleum Resources of the Mineral and Petroleum Resources of the Mineral and Petroleum Resources. | TASSARTE Sheet 49 | Plan prepared in accordance with regulation 2(2) of the Mineral and Petroleum Resources Development Act, 2002 (28 Teacher of 2002). | provided that in respect of the requirements of requirements of regulation 2(2)(g) servitudes, the registration status of regulation is not known, are depicted according to information research supplied by the Chief Surveyor-General. | PASA reference no. | APPLICANT STATEMENT APPLICANT ACTOR | (| AND SURVEYOR MB Straughan Straughan Begistration No. PLS0807 | 1732.567 737.567 737.567 737.787 | 1 | signature date | CHIEF EXECUTIVE OFFICER, PETROLEUM AGENCY SA, | |
|--|--|---|--|---|--|--|--|--|--|--|---|--|--|---|---|--|--|---|----------------|---|--|
| | | 12/3/346 | | | | conflicte Proint Linitude | 8956 20°22'ALTOLTS 32°50'ALTOLTS 32°50'ATTOLTS 32°50'ATTOLTS <td>830022 24*51*10.62569*5 830024 24*52*1.1.5020*5 830025 24*52*1.1.8687*5 810005 24*52*1.1.8687*5</td> <td> </td> <td>89974 28'52'08.5115"T 28'56'58.8720"E B10034</td> <td> </td> <td> TANGESTREET 1940 TAYOULARET TAYOULAR</td> <td> E 89990 245/2006,027315 E 89992 245/2006,59375 E 89993 245/2006,59375 E 89994 245/2006</td> <td>85999 810000</td> <td> </td> <td>TENERAL TO THE PROPERTY OF THE</td> <td>28.407 (2001) 25.0000 (2000) 25.0000</td> <td></td> <td></td> <td></td> <td>Revision: Date: 26 Sept 2018</td> | 830022 24*51*10.62569*5 830024 24*52*1.1.5020*5 830025 24*52*1.1.8687*5 810005 24*52*1.1.8687*5 | | 89974 28'52'08.5115"T 28'56'58.8720"E B10034 | | TANGESTREET 1940 TAYOULARET TAYOULAR | E 89990 245/2006,027315 E 89992 245/2006,59375 E 89993 245/2006,59375 E 89994 245/2006 | 85999 810000 | | TENERAL TO THE PROPERTY OF THE | 28.407 (2001) 25.0000 (2000) 25.0000 | | | | Revision: Date: 26 Sept 2018 |
| | | Co-ordinate List | | | | Peint Lettude 65695 28°51'29.5991'S 69896 28°51'29.9769'S 89897 28°51'30.3962'S | 89900 2873170.180775 89900 2873170.250375 89901 2873130.626375 | 69903 28°31°22.1062°5 89904 28°31°23.1062°5 89905 28°31°34.1043°5 89906 28°31°34.1043°5 | 89907 28°51'15,259'5 89908 28°51'16,504'5 89910 28°51'16,504'5 89911 28°51'8,4284'5 89911 28°51'8,4284'5 89913 28°51'8,7385'5 | 89914 28°5137.8573°5 89915 26°51'38.2657'S | 89918 26°51'39,1703'5 89918 26°51'39,1703'5 89921 26°51'39,1867'5 89922 28°51'46,2804'5 89922 28°51'46,0804'5 | 8923 28*51*0.2943*5 8932 28*51*0.2943*5 8992 28*51*0.2013*5 8992 28*51*0.2003*5 89920 28*51*0.2003*5 | 89930 28*51'47,7274'5 89931 26*51'48,0865'5 89932 28*51'48,805'15 89934 28*51'48,605'15 89934 28*51'49,7465'5 | 19936 28*5149,7663*5 19938 28*3150,544,75 19938 28*3150,643*5 19940 28*3151,043*5 19940 28*3151,043*5 | 89942 287372.80567 89942 2873.72.6467 89944 2873.72.24267 89945 287373.833747 89946 287374 | 1 1270 1240 1260 1271 1210 125 | ANYTOMSAN BASS ANYTOMSAN ANYTOMSAN ANYTOMSAN ANYTOMSAN BASS ANYTOMSAN ANYTONSAN AN | | | | Ref: wgs84teadfiles\ugm\rhino\on-shore \sept 2018 er top168\plan compilation Ower rec 2.2 bian er top158.dwn A3 |
| | | | | | | Point Libitade Linginum Print Libitade Pr | 100 | 67.22 2 2 2 2 2 2 2 2 2 2 2 2 2 2 2 2 2 2 | 10.00 (10 | 89734 20°50'0'55592" 21°26'6'50'85"E 89794 28°50'45.1340' 84735 20°50'0'0'54575 21°56'4'12491E 89795 21°50'0'45.1340' 84735 28°50'0'2'4857 21°56'8'124991E 89794 21°50'4'4. VATTAL VATTA | 1971 25 25 25 25 25 25 25 2 | 1870 1250/01.557 1250/11.257 1250/11 | 8955 25 YOGO & CAN 25 YO | 1975 \$475,1460.7 \$790,64500.7 \$8915 \$190,64500.7 \$8916 \$190,64500.7 \$8916 \$190,64500.7 \$8916 \$190,64500.7 \$8916 \$190,64500.7 \$8916 \$190,64500.7 \$8916 \$190,64500.7 \$8916 \$190,64500.7 \$8916 \$190,64500.7 \$8916 \$190,64500.7 \$8916 \$190,64500.7 \$8916 \$190,64500.7 \$8916 \$190,64500.7 \$8916 \$190,67500.7 \$8916 \$190,67500.7 \$8916 \$190,67500.7 \$8916 \$190,67500.7 \$8916 \$190,67500.7 \$8916 \$190,67500.7 \$8916 \$190,67500.7 \$8916 \$190,67500.7 \$8916 \$190,67500.7 \$8916 \$190,67500.7 \$8916 \$190,67500.7 \$8916 \$190,67500.7 \$8916 \$190,67500.7 \$8916 \$8916 \$190,67500.7 \$8916 \$8916 \$190,67500.7 \$8916 \$891 | 1976. 2017.01.0792 2025.02.0027 16412 2025.02.04.07 1970. 2025.12.6412 2025.02.027 16412 2025.02.04.07 1970. 2025.12.2027 2025.02.027 16412 2025.02.047 1971. 2025.02.02.027 2025.02.047 16412 2025.02.027 | 6970 ZF-271.26547 ZF-241.25677 ZF-241.25677 BEST, ZF-241.24079 BEST ZF-271.25257 ZF-241.2577 BEST ZF-241.2407. BEST ZF-271.2567 ZF-241.2577 BEST ZF-241.2407. BEST ZF-271.25675 ZF-241.85677 BEST ZF-241.257. | 8977 23/5/25/16/57 28/5/6/31/77 59823 28/5/17/19/5/ 19773 28/5/25/16/57 28/5/5/26/51/7 59823 28/5/5/16/5/16/ 19774 28/5/25/16/57 28/5/5/25/77 59824 28/5/5/16/16/16/ | | | edisender, Burner and Volkmann I and Sumawnre | Part of Boston 4-27 of Bartana |

| Rhino Dil and Gas Exploration South Africa Ltd | PLAN COMPRISING XX SHEETS OF AREAS FOR AN EXPLORATION RIGHT APPLICATION | The figures defined by the points A1 to A6 and B1 to 810695 | excluding the figures labled EX1 to EX77 | represents 10066.98 square kilometres of land | and according to information supplied by the Chief Surveyor-General include all or part of | 6042 farms in the provinces of Free State and XwaZulu-Natal, | 12 portions of un-surveyed State land in the province of KwaZulu-Natal, and | 5 portions of un-surveyed riverbed in the province of KwaZulu-Natal, | as per the accompanying lists, and for which application is nace for a exploration right for petroleum in terms of section 79 of the Wineral and Petroleum Resources Development Act, 2002 (Act No. 28 of 2002). | Plan prepared in accordance with regulation 2(2) of the Mineral and Petroleum Resources Development Act, 2002 (28 of 2002), | provided that in respect of the requirements of regulation 2(2)(g) servitudes, the registration status of which is not known, are depicted according to information supplied by the Chief Surveyor-General. | PASA reference no | APPLICANT signature date | PROFESSIONAL AB Straughan date | ABJEST ALLOH NO. PLOUGO! | signature date | CHIEF EXECUTIVE OFFICER, PETROLEUM AGENCY SA, |
|--|---|---|--|---|--|--|---|--|--|--|--|---|--|--|--|----------------|--|
| | 12/3/346 | | | | LONGING THE LUMB LONGING FROM LONGING LONGING | 185 MENDEAU THE SERVICE OF SERVICE SERVICE SERVICES SERVICES SERVICES SERVICE SERV | 15. 15. 15. 15. 15. 15. 15. 15. 15. 15. | | YEAR YEAR | 81033 25-22,140.2 160.05.2 100 | 11.20 2015/1.0.1.0.1.0.1.0.1.0.1.0.1.0.1.0.1.0.1.0 | EOTH EOTH | 100.002 20.2321,155 20.000 20.0 | USC STOCKLAGOF BIRGO STOCKLAGOF BIRGO STOCKLAGOF STOCKLAGOF | PART INTERPRETATION 1970 1 | | Revision: Date: 26 Sept 2018 |
| | Co-ordinate List | • | | | THE CAME THE PROPERTY FOR THE PROPERTY THE P | HIND REVENANCE STREAM HAND REVENANT REPRESENTATION OF STREAM STREAM STREAM STREAM FOR THESE STREAMS OF THE STRE | | Company Comp | 1000 2775/200-27 2772-200-27 10010 | March Marc | MICHON PROTOCOLOGY MICHON MICHO | BERUT SENTEMBER STYLKAMET BERUT BEVERARDS BEVERLANDE BERUT SENTEMBER BESTELLEN BERUT SENTEMBER BESTELLE BERUT SENTEMBER BERUT SENTEMBER BERUT SENTEMBER BERUT SENTEMBER BESTELLE BERUT SENTEMBER BESTELLE BERUT SENTEMBER BESTELLE | HOLD STETLACKY STFMASKIF HULT STETLACKY STREAMARY HOLD STETLACKY STREAMARY HULD STREAMARY HULL STETLACKY STFMASKIF HULT STATLACKY STREAMARY HULD STREAMARY HULD STATLACKY HULL STRIAMARY STREAMARY HULT STATLACKY HULD STATLACKY HULD STATLACKY HULL STRIAMARY STREAMARY HULT STATLACKY HULD STATLACKY HULD STATLACKY HULL STRIAMARY STREAMARY HULL STATLACKY HULD STATLACKY HULD STATLACKY HULL STRIAMARY STRIAMARY HULT STATLACKY HULD STATLACKY HULD STATLACKY HULL STRIAMARY STRIAMARY HULL STATLACKY HULD STATLACKY HULD STATLACKY HULL STRIAMARY STRIAMARY HULD STATLACKY HULD STATLACKY HULD STATLACKY HULL STATLACKY STRIAMARY HULL STATLACKY HULD STATLACKY HULL STATLACKY STRIAMARY HULL STATLACKY HULD STATLACKY HULL STATLACKY STRIAMARY HULL STATLACKY HULL STATLACKY STATLACKY HULL STA | BIRGA 28'571-2887 \$\$T\$76-287T GROSS \$\$T\$71-285-285-2850T BIRGA 28'4-21-2877 \$\$1000 \$\$T\$71-2878 \$\$\$\$\$1000 \$\$T\$71-2878 \$\$\$\$\$1000 \$\$T\$71-2878 \$\$\$\$\$1000 \$\$T\$71-2878 \$\$\$\$\$\$1000 \$\$T\$71-2878 \$\$\$\$\$\$\$\$\$1000 \$\$T\$71-2878 \$ | | | Fredeenter, Burger and Volkmann Land Surveyors Ref*, wgod4.cadfilas\open.rhino\ton-shore Perf. vgod4.cadfilas\open.rhino\ton-shore Perf. vgod4.cadfila |

| Rhino Oil and Gas Exploration South Africa Ltd | PLAN COMPRISING XX SHEETS OF AREAS FOR AN EXPLORATION RIGHT APPLICATION | The figures defined by the points A1 to A6 and B1 to B10695 | excluding the figures labled EX1 to EX77 | represents 10066.98 square kilometres of land | and according to information supplied by the Chief Surveyor-General include all or part of | 6042 farms in the provinces of Free State and KwaZulu-Watal, | 12 portions of un-surveyed State land in the province of KwaZulu-Natal, and | 5 portions of un-surveyed riverbed in the province of KwaZulu-Natel, | as per the accompanying lists, and for which application is made for a exploration right for petroleum in terms of section 79 of the Mineral and Petroleum Resources Development Act, 2002 (Act No. 28 of 2002). | sheet 51 | Plan prepared in accordance with regulation 2(2) of the Mineral and Petroleum Resources Development Act, 2002 (28 of 2002), | provided that in respect of the requirements of regulation 2(2)(g) servitudes, the registration status of which is not known, are depicted according to information supplied by the Chief Surveyor-General. | PASA reference no | APPLICANT signature date | PROFESSIONAL AS TRAUGHAN SURVEYOR WIS STRAUGHAN date Registration No. PLS0907 | signature date | CAPE TOWN CAPE TOWN |
|--|--|---|--|---|--|---|--|--|--|---|--|---|--|--|---|----------------|--|
| | Œ | D. | | | | D655 28*55'02.4350'5 D656 28*55'02.45651*5 | 1.051.0 10.051 2.0525.05.05.7.15. 05.013. 05.0 | 0662 28°54'56.0981'5 0663 28°54'56.75563°5 0665 28°54'56.7523°5 0665 28°54'56.1253°5 | 10000 27.07.12.12.12.12.12.12.12.12.12.12.12.12.12. | 810674 28"54"51.8436"5 810674 28"54"52.5932"5 810675 28"54"53.7036"5 | 10.00 | 1564 1745 1566 1745 1567 | 2.5 STOTE ALONG THE THORN OF THE THE THORN O | 1932 Barrer 1, 20 to Local 1932 | | | Date: 26 Sept 2018 |
| | 10/2/2/6 | 12/0/21 | | | | | 2907.16.18.17.1 2907.16.18.17.1 2907.16.18.17.1 2907.17.25.19.1 2907.17.26.17.1 2907.17.26.17.1 | 2002/1503/C 00000 255902.20075 29003. 2002/1503/C 00050 25592.2005 29003. 2002/1304/C 00050 25592.2005 29003. 2002/1304/C 00050 25592.2005 29003. | 10624 10624 10627 | 9902203299°E 810529 28°55.5995°E 8902203299°E 810520 28°54°55.660°E 82°0221.3467E 82°0221.3563E 82°0221.3563E | ### 10023 25-54.00% 25-54. | 29 0222-01511 313640 28-519.07.2 29 0225-06411 810642 28-5190,793 29 0225-06411 810642 28-5190_189 29 0225-06511 810644 28-5502,843 29 0220,793,843 29 0220,793,843 20 0230,843 20 0230 20 023 | THERE S. 1999/2005 22 00000 11/10/2005 11/10 | 200746.6007 10004 20194.10 10101 200746.6007 10005 20194.10 10101 200746.6007 10100 20194.10 10101 200746.6007 10100 20194.10 10101 | | | Revision: |
| | المراجعة الم | Co-ordinate List | | | | Legitude Longback Longback | 0525 28'54'06,7734'S 20'01'54,3435' 0527 28'54'07,347'S 20'01'56,0531' 0528 28'54'07,7377'S 29'01'56,0531' 0529 28'54'04,3185'S 29'01'56,4629' | 0530 28°54'08,1754'5 39'01'77,5464' 0531 28°54'09,2384'3 29'01'58,6531'5 0532 28°54'08,7785'5 29'00'03385 | 1555 TAYLOLOGY TO TOTAL CONTROL OF THE TOTAL CONTRO | 0541 28°54115841°5 29°0207.1922°E 810585 28°5440.0543°S 0542 28°5411.9188°S 29°0207.3775°E 810585 28°5440.7846°S 0543 28°5412.4378°S 39°0207.3775°E 810580 28°5444.8461°S | 46 TENTO 1987 1 TOTAL DEPO 2007 1 TOTAL DEPO 200 | 23. 35974,53697 37029,43567 10009 387954,53757 24. 37471,23697 37023,6420 10009 38794,5217757 24. 37471,52697 37022,64207 10009 38794,521757 25. 37471,52697 37022,64207 10009 38794,5420757 25. 37471,54207 37022,64207 10009 38792,5420757 26. 37471,54207 37027,53757 10009 38792,5420757 26. 37471,54207 37027,53757 10009 38792,5420757 | 20 | | | | A(Phino) On-Shore |
| | | | | | | Poer Lattade Longitude Poer Lattade La | REGOR PRESULATOR SPETTALEONY THANKS DEPTACELLY STRUCKLAND RANGE SPESTAL SPECTAL SPEC | 10.042 20.510.08597 10.012.80151 10.0161 20.510.7005 20.014.0408 10.0451 20.015.0751 10.0451 20.015.0751 20.0151 2 | 1004 2579 (247) 2017 (247) 2017 (249 | | ACCOUNTS ACCOUNTY ACCOUNTS ACCOUNTS ACCOUNTS | 15244 1575-15381' 27141-2667 16668 1575-155-15 2754-157-17 1516 | 100.00 1 | NATIONAL SANCOLARE COME AND ASSOCIATE SANCOCARE CARREST CARRES | | | Friedbender, Burger and Volkmans Land Soneptors RFF wysod, parfills is gelenbooth, 7500, Inner ont a served of the |

| Rhino Oil and Gas Exploration South Africa Ltd | PLAN COMPRISING XX SHEETS OF AREAS FOR AN EXPLORATION RIGHT APPLICATION | The figures defined by the points A1 to A6 and B1 to B10695 | excluding the figures labled EX1 to EX77 | represents 10066.98 square kilometres of land | and according to information supplied by the Chief Surveyor-General include all or part of | 6042 farms in the provinces of Free State and KwaZulu-Natal, | 12 portions of un-surveyed State land in the province of KwaZulu-Natel, and | 5 portions of un-surveyed riverbed in the province of KwaZulu-Natel, | as per the accompanying lists, and for which application is made for a exploration right for petroleum in terms of settion 79 of the Mineral and Petroleum Resources Development Act. 2002 (Act No. 28 of 2002). | sheet 52 | Plan prepared in accordance with regulation 2(2) of the Mineral and Petroleum Resources Development Act, 2002 (28 of 2002). | provided that in respect of the requirements of regulation 2(2)(g) sarvitudes, the registration status of which is not known, are depicted according to information supplied by the Chief Surveyor-General. | PASA reference no | | Stgrature oute | PROFESSIONAL MS Straughan date Registration No. PLS0807 | | signature | CHIEF EXECUTIVE OFFICER, PETROLEUM AGENCY SA, | CAPE LUWIN |
|--|---|---|--|---|--|---|--|--|---|--|--|---|--|--|--|---|---|-----------|---|--|
| | | 12/3/346 | | | | 26'12'4651'5 28'53'04.466'F 28'30'44,434'S 28'53'04.466'F 28'30'44,434'S 28'53'04.446'F | ### 1744.54.75 #################################### | 28794422047 2875204146T EG EG-45 28754452687 2875245481TE EG EG-45 28754457475 2875245481TE EG EG-45 2875445775 2875245481TE EG EG-45 2875445775 2875245189TE EG EG-45 28754457775 2875245189TE EG EG-45 2875445775 2875245189TE EG EG-45 287545775 2875245189TE EG EG-45 2875445775 2875245189TE EG EG-45 2875445775 2875245189TE EG EG-45 287545775 EG-45 28754775 EG-45 287545775 EG-45 287545775 EG-45 28754775 EG-45 287545775 EG-45 28754775 EG-45 2875475 EG-45 28754775 EG-45 2875475 EG-45 2875475 E | | 227272.02475 2473121.51377 EXG EC-97 227292.253575 2475131.1137°C EXG EC-97 | | | | THE PRINCE THE | 2.07.2004.05.07 20.04.05.05 2.04.05.05 2.04.05.05 | | 28-1130-750-75 | | | Revision: |
| | | Co-ordinate List | | | Figure Patient Latitude Lampitude DL 00.61. 2379573.66557 2879.07.38.078. DD 00.62. 2879573.8647 287973.89851. | DG EGG-151 #F \$700,775.5 #SS-95.65.050F. DG EGG-152 #F \$700,055.7 \$25710,7569.F. DG EGG-153 #SF70,055.7 \$25710,7569.F. DG EGG-154 #SF70,055.7 \$25710,0567.F. | Dec. 2014 Dec | TO CLOST STREET, STREE | CO | 37. E4.43 28*9544.2943 28*9012.04274 | DI 101-66. 2010/101/2017 101/2 | 15-00 0.0 1.000 | BA1 BC BC BC BC BC BC BC B | D1-06 PST-94-00-7 PST-94-00-7 D1-06 PST-94-00-7 D1-06 PST-94-00-7 D1-06 PST-94-00-7 D1-06 PST-94-00-7 D1-06 PST-94-00-7 D1-06 D1-06 PST-94-00-7 D1-06 D1-0 | EG EU-3 MEJ-1/201812 MEJ-2018/CF EU-3 E | DEC DEC TREETMENT DEC DEC | 203 AMSSYMESTER (1000MSTERM 11700) 203 3.000MSTERM | | | Ref: wgs84\cadfilestogm\rhino\on-shore |
| | | | | | Rigure Point Lattude Longitude EXI EXI:3 28°37'36.0695'S 28°37'36.0681'S EXI EXI:3 28°37'36.8150'S 28°37'26.8150'S | EXT EX13 22.5774.00975 22.55.53.873.TE EXT EX13 EXTENSIONS 22.55.53.873.TE EXT EXT EXT EXT EXT EXT EXT EXT EXT E | E11 E14.0 26.7720.8885° 26.353.7743.885° 26.353.7743.885° 26.357.7743.885° 26.357.7743.885° 26.357.7743.7743.895° 26.357.77457.77457.77577777777777777777777 | EQ. EQ.12 287371.42475 287576.48677 EQ. EQ.13 287376.29475 287576.43675 EG. EG.14 | Dis. Dis. | EX. EX22 28:3744,56275 28:5870,08376 EX. EX23 28:3731,8099'S 28:5870,2370°E EX. EX34 28:3721,3237'S 28:5870,7370°E | Delical Representations 185720.1879 Delical Representation 18 | 20 2013 25 25 25 25 25 25 25 2 | EQ 05.499 APPROMOS SERVISIA APPRILATE OF APP | DOC DOC-44 TRESPERMENTS DRIVING AND STATEMENT DRIVEN DRIVEN DRIVEN DRIVEN BRIDER | EXT EXL-50 28°35'57.9378° 28°31'23 4916" EXT EXL-53 28°35'45.0630" 28°35'345.073 EXT EXL-53 28°35'40.558? 28°35'18.3168°E | Dec. Dec. | SX1 SX1-60 38°38'A1780'S 38°58'A1780'S SX1-80 SX1-80 S8°58'A1780'S 38°58'A1780'S SX1-80 SX1 | | | Friedlaender, Burger and Volkmann Land Surveyors PO Box 154, Stellenbusch, 7599. |

| Rhino Oil and Gas Exploration South Africa Ltd | PLAN COMPRISING XX SHETS OF AREAS FOR AN EXPLORATION RIGHT APPLICATION | The figures defined by the points A1 to A6 and B1 to B10595 | excluding the figures labled EXt to EX77 | represents 10066.98 square kilometres of land | and according to information supplied by the Chief Surveyor-General include all or part of | 6042 farms in the provinces of Free State and Kwazulu-Natal, | 12 portions of un-surveyed State land in the province of KwaZulu-Natal, and | 5 portions of un-surveyed riverbed in the province of KwaZulu-Natal, | as per the accompanying lists, and for which application is made for a exploration right for petroleum in terms of section 79 of the Wineral and Petroleum Resources Devalopment Act; 2002 (Act No. 28 of 2002). | sheet 53 | Plan prepared in accordance with regulation 2(2) of the Mineral and Petroleum Resources Development Act, 2002 (28 of 2002), | provided that in respect of the requirements of regulation 2(2)(g) servitudes, the registration status of which is not known, are depicted according to information supplied by the Chief Surveyor-General. | PASA reference no. | APPLICAMT signature date | PROFESSIONAL LAND SUB- LAND SURVEYOR MB Straughan date Registration No. PLS0907 | | signature date | CHIEF EXECUTIVE OFFICER, PETROLEUM AGENCY SA, | CARE IUMN |
|--|--|---|--|---|---|--|--|--|--|--|--|--|--|--|--|--|----------------|---|--|
| | | | | | 29°05'348,3027'5 29°05'28,4007'5 | 29'05'28.0581'5 29'05'78.2284"5 29'05'78.2284"5 | 29'05'18.4641'5 29'05'22.4045'5 29'05'25,4883'5 | G ESS-10 28765/A.16875 1977-9.0.5407F G ESS-10 28765/A.17857 1977-9.1783-17 G ESS-20 28765/A.17857 1977-9.18647 E G ESS-21 28765/2.96687 1977-9.18647 E | 29'05'37.237'5 29'05'37.2336'5 29'05'32.3256'7 29'05'32.7896'7 29'05'30'50'70'7 | 6 EG-29 29'03'16.294'3 19'47'3.20G'C 6 EG-30 29'03'18.13'3 19'47'8.262'1' 6 EG-31 29'03'7.2 466'7'5 19'47'9 19'47'9 | 29-05/12/38857 29-05/12/35/45/57 29-05/12/35/45/57 29-05/16/35/25/806675 19-05/16/35/25/806675 | Col. | 29*05*37.5125*3 29*05*32.445*3 29*05*32.45*3 | 29'05'40,73'5'2'5' 29'05'40,34,75'5' 29'05'40,34'5' 28'05'40,773'3' 28'05'40,773'3' 28'05'40,773'3' | 100.000 100. | 255 ER-66 297/69/05/21/51 29-170-5-546/4" DR ER-67 397/690_29/17/51 29-170-5-546/4" | | | Date: 26 Sept 2018 |
| | 12/3/346 | | | | 28.28.24.25.38. 28.28.24.25.38. 28.28.24.25.39. 28.28.24.25.99. 28.29.28.24.29.99.5 | 28'22'21'31'94'' 28'31'41.852'E 28'28'31.863'' 28'31'30.63''E 28'28'3.863'' 28'31'3550'E 28'28'12,7563'' 28'31'36,702'E | 2672811.05445 2573195,9902°C 2672811.05405 2473195,9005°C 2672809,94125 2653137,2136°C 2672808,75565 2653137,2120°C | 22 03 24,2865 2 25 48,24,4818 1 25 25 25 25 25 25 25 25 25 25 25 25 25 | | 29'03'44'55 27'46'52,5'46'T. 29'03'18,77'14'5 27'46'55,0'50'T. 29'03'18,460'Y. 27'46'54,0'243'T. | ### 1990/16.00015 24-6552-2020T 24-6552-20 | 201120.04277 SWYZIA.0007. 201120.06073 SWZIA.0007. 201120.0 | 2910258.23555 2944750.0359°E 2910236.93635 2944750.2355°E 2910236.93635 2947755.3305°E 2910236.93635 2947755.2305°E | 2000055755 2 Pare 60001010; 200005775 2 Pare 6000578; 20000570575 2 Pare 6000578; 2000057775 2 Pare 6000578; 200005775 2 Pare 6000578; 2000057775 2 Pare 6000578; 200005775 2 | | 29°05'02,03786'S 29"47"42.0393'E | | | er top158.cmg A3 Revision: |
| | Co-ordinate List | | | | Higher Polyre Laifude Lampitude EG | DG 05-76 18-78-748-5 18-517-76-5 DG 05-78 18-78-5518-7 18-51-20-265-5 DG 05-78 18-78-555-552-7 18-517-20-57-5 DG 05-79 18-78-555-552-7 18-517-20-57-7 | D3 01-04. | 20 05-45 - 12-20 - 12- | CO CO CO CO CO CO CO CO | D3 D5-95 28:28'92.86.88'S 28:57.28'93'E ECS 28:29'10.6180'S 28:57'91.06180'S 28:57'93'85'S 28:57'97.96'85'S 28:57'97.96'85'S 28:57'97.96'85'S 28:57'97.96'85'S 28:57'97.96'85'S 28:57'97.96'85'S 28:57'97.96'85'S 28:57'97.96'85'S 28:57'97.96'85'S 28:57'97'97'87'S 28:57'97'97'87'S 28:57'97'97'87'S 28:57'97'87'S 28:57'97'87'S 28:57'97'87'S 28:57'97'S 28:5 | ROS ROSPILATOR RESCRIPTION | 50 00-304 METROPASSYS SINGUISMENT OF 00- | RG BO-112 287-291-51075 287-519-11085 E | DO DO DO DO DO DO DO DO | 0.0 0.0.2.3 20.0.2.0.0.0.0.0.0.0.0.0.0.0.0.0.0.0.0. | DO DO-133 JWT-WEST-STATES 2855/45.08579 | | | Ref: wgs84/cadfiles\ogn\rhino\on-shore \sept 2018 er top158\plan compilation Dwg: reg 2.2 plan er top158.chg A3 |
| | | | | | Point initude 5G-14 2872/51.3382's 5G-15 2872/52.0142'S | 250 20-10 22 72 72 72 72 72 72 7 | 2002 | | DO DO-D 20'70'S. Lawl'S 25'50'S. SERVITOR | DG DG-35 28*28*31.2746** 28*28*31.2746** EG EG-36 28*28*46.2253** 28*507.7084** EG EG-37 28*28*46.2394** 28*507.7084** | 50.50.31 \$20.50.50.50.50.50.50.50.50.50.50.50.50.50 | 00 050-40 1970/77,1107 1970/47,1107 1970/ | DOC | DO DOA'S 287971.866681 87990.60016°F | DO GO-64 TETTER-REPERS TETTER-REPERS | EG-73 28°28'41,6432'5 EG-73 28°28'40,5058'5 | | Efelipanie Burac and Volumen I and Stummen | |

| Rhino Dil and Gas Exploration South Africa Ltd | PLAN COMPRISING XX SHEETS OF AREAS FOR AN EXPLORATION RIGHT APPLICATION | The figures defined by the points A1 to A6 and B1 to B10895 | excluding the figures labled EX1 to EX// | represents 10066.98 square Kilometres of land and according to information supplied by the Chief Surveyon-General include all or part of | 6042 farms in the provinces of Free State and KmaZulu-Natal, | 12 portions of un-surveyed State land in the province of KwaZulu-Natal, and | 5 portions of un-surveyed riverbed in the province of KwaZulu-Natal, | as per the accompanying lists, and for which application is section 79 of the Mineral and Petroleum in terms of section 79 of the Mineral and Petroleum Resources Devalonment Art. 2002 (Act No. 28 of 2002). | sheet 54 | Plan prepared in accordance with regulation 2(2) of the Mineral and Petroleum Resources Development Act, 2002 (28 of 2002), | provided that in respect of the requirements of regulation 2(2)(g) servitudes, the registration status of which is not known, are depicted according to information supplied by the Chief Surveyor-General. | PASA reference no | APPLICANT signature date | PROFESSIONAL 26 Sept 2018 LAND SURVEYOR MB Straughan date Redistration No. PLS0907 | | signature date | CHIEF EXECUTIVE OFFICER, PETROLEUM AGENCY SA, |
|--|--|---|--|---|--|--|--|--|---|---|--|--|--|--|---|----------------|--|
| | | | | Point EX6-1 EX6-2 | 206-5 206-5 206-5 | EXE-10 EXE-11 EXE-12 | EXG-13 EXG-14 EXG-15 EXG-15 | | 505-23 907-1 | 2 | ECO. | 50-75 50-76 50-76 50-77 | DOCAL STREET, STRE | 100 000 STATES TATES TO THE TOTAL TO THE TOTAL TO THE TOTAL TO THE TOTAL TATES TO THE TOTAL TO THE TOTAL TATES TO THE TOTAL TA | 100.2 | | Date: 26 Sept 2018 |
| | 12/3/346 | | | Figure Point Latitude Complicate Dist EG-Lise 39'99'24'3868'3 39'99'03.88'4 29'97'03'03'03'03'03'03'03'03'03'03'03'03'03' | B55 E55-537 25'00'44.05'45' 25'7703.030'FC B58 E55-538 25'70'45.05'85' 25'7703.030'FC B58 E55-538 25'774.05'85' 25'7703.030'FC B59 E55-538 25'774.05'85' 25'77703.030'FC B59 E55-538 25'774.05'85' 25'7703.030'FC B59 E55-538 25'774.05'85' 25'77703.030'FC B59 E55-538 25'774.05'85' 25'774.05'85' 25'77703.030'FC B59 E55-538 25'774.05'85' 25'774.05'85' 25'77703.03'FC B59 E55-538 25'774.05'85' 25'77703.03'FC B59 E55-538 25'774.05'85' 25'77703.03'FC B59 E55-538 25'774.05'85' 25'77703.03'FC B59 E55-538 25'77703.03'FC 25'77703.03'FC B59 E55-538 25'77703.03'FC 25'7703.03'FC B59 E55-538 25'77703.03'FC 25'7703.03'FC B59 E55-538 25'77703.03'FC 25'7703.03'FC B59 E55-538 25'77703.03'FC 25'7703.03'FC B | 29'07'45,3682'5 29'07'35,3117'5 29'05'35,7168'5 29'05'35,8549'5 | DS DS-700 37-DS-4/447"5 37-84/46,6644"E US DS-700 37-DS-4/447"5 37-84/46,6647"E DS DS-700 37-DS-34/487"5 37-84/46,667"E DS DS-700 37-DS-34/48875 37-84/46,667 DS-700 37-DS-34/48875 37-84/46,667 DS-700 37-DS-34/48875 37-84/46,667 DS-700 37-DS-34/48875 DS-700 DS-700 37-DS-34/48875 DS-700 DS-700 DS-700 DS-700 DS-700 DS-700 DS-700 DS-700 D | COC COCCAS COLUMN COLUMN COCCAS COCA | 25"05"32,1980"5 25"05"30,6376"5 | 29'05'30,3826'3 29'05'30,380'3 29'05'20,781'3 29'05'28'38'3 | CO DOS-100 ENGINEERING STREETH S | 164 02-277 2979-258-228-328-416-258-416-258-416-258-416-258-416-258-416-258-416-258-416-258-416-258-416-288- | 150 150-151 | DE DES-20 | DO 155-36 350584531-5 39744534-5 DO 155-30 350584531-5 39744534-5 | | 2.2 plan er topisskomp As |
| | Co-ordinate List | | | | | | | | | | CO COLUMN COLUM | | | | | | Ref: wgs4/cadfilestoparrhinolan-shore sec. 1sop 2018 pr con58/blan compilation lower reg 2.2 |
| | | | | Figure Point Latitude Lengthade EXS EX-68 JATURENALIZES 254*TOLAGOTE EXS EX-69 274*TOLAGOTE 274*TOLAGOTE EX EX-70 273*TORDALIZES 274*TOLAGOTE | EX DG-71 23*05138807 23*05338807 EX DG-73 23*051328807 23*05338807 EX DG-73 23*051327867 23*05333807 EX DG-73 23*051327867 23*0553377867 | ESS 665-76 2PR013,4886-75 2PV46A3,59AFE ESS 625-77 2PV613,4886-75 2PV46A3,59AFE ESS 625-77 2PV613,4886-75 2PV46A3,890-75 2PV46 | EG 55-40 2000 2007 129-672-1383** EG 55-40 2000 2305** 129-672-1383** EG 50-41 2000 65-230** 129-672-1383** EG 50-40 2000 65-230** 129-672-1383** EG 50-40 2000 65-230** 129-672-1383** | DG DGS44 20'00'06.500"3 29'6'S.DD47 | 255 EUS-90 23705'00.31870'S 23"46'01.2463'E ESS EUS-91 23"05'05.9300'S 23"46'00.273.2"E ESS EUS-92 23"55'5.4073'S 23"46'07.2255"E | DEC DEC | 105 102-00 A STRUMENSON OF MINISTERS OF MINI | DS 05-107 2004644192 3 9 9 9 0 0 0 0 0 0 0 0 0 0 0 0 0 0 0 0 | 100 | DES DES-LOS 2009/2018/05 2009/2018/05 DES DES-LOS 2009/2018/05 2009/2018/05 2009/2018/05 DES DES-LOS 2009/2018/05 2009/2018/05 2009/2018/05 DE 2009/2018/05 <t< td=""><td>25. RE-LIS 20050-48879 SF090-6177F</td><td></td><td>Finedisender, Burger and Volkinsam Land Surveyors Po De str & Stellebrach S. Stellebrach S. Per Port Str. Str. Stellebrach S. Str. Str. Str. Str. Str. Str. Str. S</td></t<> | 25. RE-LIS 20050-48879 SF090-6177F | | Finedisender, Burger and Volkinsam Land Surveyors Po De str & Stellebrach S. Stellebrach S. Per Port Str. Str. Stellebrach S. Str. Str. Str. Str. Str. Str. Str. S |

| Rhino Oil and Gas Exploration South Africa Ltd | PLAN COMPRISING XX SHEETS OF AREAS FOR AN EXPLORATION RIGHT APPLICATION | The figures defined by the points A1 to A6 and B1 to B10695 | excluding the figures labled EX1 to EX77 | represents 10066.98 square kilometres of land | and according to information supplied by the Chief Surveyor-General include all or part of | 6042 farms in the provinces of Free State and KwaZulu-Natal, | 12 portions of un-surveyed State land in the province of KwaZulu-Natal, and | 5 portions of un-surveyed riverbed in the province of KwaZulu-Natal, | as per the accompanying lists, and for which application is made for a exploration right for petroleum in terms of section 79 of the Mineral and Petroleum Resources Development Act, 2002 (Act No. 28 of 2002). | sheet 55 | Plan prepared in accordance with regulation 2(2) of the Mineral and Petroleum Resources Development Act, 2002 (28 of 2002), | provided that in respect of the requirements of regulation $2(2)(g)$ servitudes, the registration status of which is not known, are depicted according to information supplied by the Ohief Surveyor-General. | PASA reference no. | APPLICANT signature date | 18 1 26 26 | LAND SURVEYOR MB STRAUGHAN GATE REGISTRATION NO. PLS0907 | | signature | CHIEF EXECUTIVE OFFICER, PETROLEUM AGENCY SA, | CAPE LOWN |
|--|--|---|--|---|---|--|--|--|---|--|--|--|--|--|--|--|--|-----------|---|--|
| | | | | | | 29'03'14.8310'5 29'03'10.4060'5 29'03'33.2865'5 | D3 D9-136 197095-4A177 197095-4 | CALO CALON AND SERVICES OF STRUCTURE CALOUR | TOO STORY STORY | DELO DELO-12 JR-44/10.5189'S 2973/137.4989"E DELO DELO-13 JR-44/10.5289'S 2973/41,3498"E DELO DELO-14 JR-44/10.5841'S 2973/43,1279"E | BLO 0.126.5 \$100.055.60.75 \$211.54.10.70 COLO 0.10.7 \$100.055.60.77 \$211.54.10.70 COLO 0.10 \$100.055.60.77 \$211.54.10.70 COLO 0.10 \$100.055.60.77 \$211.75.75.77 COLO 0.10.70.70.70.70.70.70.70.70.70.70.70 COLO 0.10.70.70.70.70.70.70.70.70.70.70.70.70.70 | Line Digitar Control Control | CH1 CL1 ZETFOLSENET ZE | DIR DIRA REPRODOSTS SETHIABRY DIR DIRA REPRODOSTS SETHIABRY DIRA REPROSTATS SETHIABRY DIRA REPROSTATS SETHIABRY DIRA SETHIABRY SETHIABRY DIRA SETHIABRY SETHIABRY DIRA SETHIABRY SETHIABRY | 28°34'47'2059"5 28°34'50,7008"5 28°34'59,5410"5 28°35'03,0360"5 | DELTA MARCHANES RESIDENCE DELTA LATE DELTA MARCHANES DELTA MARCHANES DELTA MARCHANES DELTA MARCHANES DELTA DELTA | 28*35*74,41.69*5 28*35*27.91.81*3 | | | Date: 26 Sept 2018 |
| | 2.000 | 12/3/346 | | | | Figure Point Labrade Longitude Discourse Longitude Discourse Disco | E6 | 100 COUNTY TO CO | DO DO-64. DEVENTABLES SETECTIONS | 29°03'25.8747"5 29°03'26.8747"5 | DO 100-40 PATRICIA STRUCTURE DE DES CONTROL DE DES CONTROL DE DES CONTROL DE DE DES CONTROL DE | 100 | CON-100 STATUTION STATUTOR CON-100 STATUTOR C | DES-14 STRUTT-RESPT STRUTT-RESPT | 29'02'17.9189'S 29'02'17.9189'S 29'02'15.930'S 29'02'15.930'S | 100 | DO 10-10-10 19-20-10-10-10-10-10-10-10-10-10-10-10-10-10 | | | DWHS: reg 2.2 plan er top158.dwg A3 Revision: |
| | 4.5 4.5 5.5. | Co-ordinate List | | | | | | | | | | 100-0 100- | 10 10-44 | | | | | | | |
| | | | | | | Figure Point Latitude Longidude ESB ESB-3 23'01'22.6985'S 29'45'1.737'8"E DS DSB-3 29'01'52.6985'S 29'45'5.04'E ESB ESB-3 29'01'11.777'4"S 39'45'5.74"E | Edd (1845 29°C) 13.664°C 19°4°C 550BC°C 180°C 18 | ER ER-ALI 28°11'54.7280°S 28°45.5337°S ER ER-ALI 28°11'54.7280°S 28°45.6502°C ER ER-ALI 28°11'54.7280°S 28°45.6502°C ER ER-ALI 28°11'54.7280°S 28°45.6502°C ER ER-ALI 28°11'54.7280°S 28°45.6502°C | DE DE-15 29/07/6,021/3 29/15/6,41/37 DE DE-15 29/07/6,41/3 29/15/6,41/3 DE DE-15 29/07/6,41/3 29/15/6,41/4 DE DE-15 29/07/6,41/3 29/15/4,44/3 DE DE-15 29/07/6,41/3 29/15/4,44/3 DE DE-15 29/07/6,41/3 29/15/4,44/3 DE DE-15 29/07/6,41/3 29/15/4,44/3 DE-15 29/07/6,41/3 29/15/4,44/3 DE-15 29/07/6,41/3 29/15/4,41/3 DE-15 29/07/6,41/3 DE-15 29/07/6,41/3 29/15/4,41/3 DE-15 29/07/6,41/3 | ESS ESS-21 29'02'73.69'12'5 29'45'02.2066'TE ESS ESS-23 29'02'34,1786'S 29'45'02.5417'E ESS ESS-23 29'02'74,329'YS 29'45'51489'YE | 265 269-25 250-24,220-27 | 100 100.01 100. | Day Day 28 SUPULADISATE STREET, ALBOYED | 200 204-44 200-201-201-201-201-201-201-201-201-201- | Cod Dec. Trendschaft Strational DS Dec. Trendschaft Strational DS | 200 0500 2500 2500 2500 2500 2500 2500 | DO DGA 25 PAYALINY DO DGA 25 PAYALINY DG DGA 27 PAYALINY DG DG DGA 27 PAYALINY DG | | | Findlentlet, Burger and Volkmann Land Surveyors Ref: #gs54\cadfiles\og#\rhino\on-shore 1-27 at assector 27 at 887808 enrain inc@hosurveyco.za Isept 2016 enr copisSiplan compilation |

| C | | | _ | | | | | | | | | | | | | | | |
|--|---|--|---|---|---|--|--|---|--|---|--|--|--|--|-------------------------------|----------------|---|--|
| Rhino Oil and Gas Exploration South Africa Ltd PLAN COMPRISING XX SHEETS OF AREAS FOR AN EXPLORATION | The figures defined by the points A1 to A6 and B1 to B10695 | excluding the figures labled EX1 to EX77 | represents 10066.98 square Kilometres of land | and according to information supplied by the Chief Surveyor-General include all or part of | 6042 farms in the provinces of Free State and KwaZulu-Natal, | 12 portions of un-surveyed State land in the province of KwaZulu-Natal, and | S portions of un-surveyed riverbed in the province of KwaZulu-Natel, | as per the accompanying lists, and for which application is made for a exploration right for perroleum in terms of section 79 of the Mineral and Petroleum Resources Development Act, 2002 (Act No. 28 of 2002). | sheet 57 | Plan prepared in accordance with regulation 2(2) of the Mineral and Petroleum Resources Development Act, 2002 (28 of 2002), | provided that in respect of the requirements of regulation 2(2)(g) servitudes, the registration status of which is not known, are depicted according to information supplied by the Chlef Surveyor-General. | PASA reference no. | APPLICANT signature date | PROFESSIONAL LAND SURVEYOR WB Straughan date Registration No. PLS0907 | | signature date | CHIEF EXECUTIVE OFFICER, PETROLEUM AGENCY SA, | CAPE LOWN |
| | | | | | 203 BOL-121 21'50'04-712'5 NY-39'06.0007"E 203 BOL-123 21'50'80'42'70'5 13'79'06.0007"E 204-124 21'50'81'30'7 13'79'06.0007"E 205-124 21'50'81'30'7 13'79'06.0007"E | CO. D24-13: 2755-6702°S 39°3"-CG-SCRET CO. D24-13: 2755-6718-08°S 39°3"-CG-GUT CO. D24-13: 2756-0748-13: 270°0-763-15 CO. D24-13: 2755-076-15°S 39°3"-25°3"-5 | COS DOCA-129 2NYS-33-1722'S 2NYS-33-00CPT COS DOCA-120 2NYS-34-172 COS DOCA-127 CO | GO ROLLAL REVISIONER THIRD SHOPE | 22-4-14 22-5-20 1912*3 12*3-5-20 1915*5 23*3-20-20 25*4-14 23*5-5-20 1915*5 23*3-20-20 25*4-14 23*5-20-20*2-14 23*5-20-20 25*4-14 23*5-20-20 25*4-14 23*5-20-20 25*2-20-20*2-20*2-20*2-20*2-20*2-20*2-20 | OLO DOM-AND 19 FF SECTION TO THE PERSONNET OLO DOM-AND 19 FF SECTION TO THE PERSONNET | 100.000 100. | 66 EG64 87597168675 3797975777 66 EG64 875971687 3797974070 56 EG64 875971687 379797407177 56 EG64 8759716877 379797407177 56 EG64 875976677 37979747777 | 10 10 10 10 10 10 10 10 | 2021 DOTA 9 WESTALDRICK STRUCTURES OF STRUCT | 77 D27-1 INVESTMENT BYFULLENT | | | Date: 26 Sept 2018 |
| | 12/3/346 | | | | 28*59*43.4580*5 29*30*01.1801*E 28*59*57.0164*5 29*30*04.9602*E 28*59*41.7807*5 29*30*76.65244*E | 28'59'02.38'28'5 29'76'76.38'58'E 28'59'02.38'28'5 29'38'90.433"E 28'58'58.73'78' 28'38'90.6433"E 28'58'51.1196'8 28'38'38.6672"E | 26'58'30,8565'5 25'35'44,55548'E 28'58'34,5565'5 29'35'94,5550'E 28'58'32,3126'5 29'36'04,455'5' | DAY DAYS A SERVINGS SERVINGS DAY | | | | | | Col. | | | | 2.2 plan er tcp168.dwg A3 Revision: |
| 1.1 | co-ordinate List | | | | | | | | | | | | | THE THE STATE OF T | - 1 | | - | Ref: WgSS4\cadfiles\opm\rhino\on\shbre \sept 2018 er tcp158\plan compilation Dwg: reg 2.2 |
| | | | | Figure Point Latitude Langitude ECO ECO-10 2873730,753.13 29755.4073.0°E ECO ECO-11 2873701,842675 287355,52777°E | BZ08 SZD-11 2877-45 J887-5 37570.560FE | BG21 BC3-3 BF27-0A.BBG072 BF27-0A.BBG072 BG21 BC31-4 BF37-0A.BBG072 BF37-0A.BBG072 BG31 BC31-6 BF37-0A.BBG072 BF37-0A.BBG072 BG31 BC31-6 BF37-0A.BBG072 BF37-0A.BBG072 | PALL PALL R. S. SALATOR | 1772 1773 1774 1775 | EGZ EGG1-8 287-970-04-0573 29-22-11-04-0575 EGZ EGG1-9 287-97-10-057-17-19-05-05-05-05-05-05-05-05-05-05-05-05-05- | COL. DOZALU TAVARASON PANTOLISMEN | 121 122. | D23 D25,3 EFFT-65,1876 FFFT-75,1864 | DEG DEG-4 PSECTION STORY STO | 100 | AHUTATORI SAMBULSAN MYON UN | | Establicanter Brings and Uniteracon Lond Summan | Thermenier, Burger, and Volkmann, Land Surveyors Re 1-27, 21 8984004 1-27, 21 6978088 - mail info@hysurvey.co.za |

| PLAN COMPRISING XX SHEETS OF AREAS FOR AN EXPLORATION RIGHT APPLICATION The figures defined by the points A1 to A6 and B1 to B10695 excluding the figures labled EX1 to EX77 | represents 10066.98 square kilometres of land and according to information supplied by the Chief Surveyor-General include all or part of Surveyor-General include all or part of Surveyor-General include all or part of KwaZulu-Natal, 12 portions of un-surveyed State land in the province of KwaZulu-Natal, and KwaZulu-Natal, and KwaZulu-Natal, as per the accorpanying lists, and for which application is series Sportions of un-surveyed state land in the province of KwaZulu-Natal, and Sportions of un-surveyed state land in the province of KwaZulu-Natal, as per the accorpanying lists, and for which application is series Sheet 58 Plan prepared in accordance with regulation 2(2) of the Mineral and Petroleum Resources Development Act, 2002 (28 Of 2002), Provided that in respect of the requirements of Surveyor-General. Provided that in respect of the requirements of Surveyor Surveyor Surveyor-General APPLICANT Signature APPLICANT Signature APPLICANT Signature ABSTATUGHAN Registration No. PLS0907 PLS0907 |
|---|---|
| | Per |
| 12/3/346 | Figure Point |
| Co-ordinate List | Figer Field School-deep School-deep |
| | Per |

| Rhino Oil and Gas Exploration South Africa Ltd | PLAN COMPRISING XX SHEETS OF AREAS FOR AN EXPLORATION RIGHT APPLICATION | The figures defined by the points A1 to A6 and B1 to B10695 | excluding the figures labled EX1 to EX77 | represents 10066.96 square kilometres of land | and according to information supplied by the Chief Surveyor-General include all or part of | 6042 farms in the provinces of Free State and KwaZulu-Natal, | 12 portions of un-surveyed State land in the province of KwaZulu-Natal, and | 5 portions of un-surveyed riverbed in the province of KwaZulu-Natal, | as per the accompanying lists, and for which application is nade for a exploration right for petroleum in terms of section 79 of the Mineral and Petroleum Resources Development Act, 2002 (Act No. 28 of 2002). | sheet 59 | Plan prepared in accordance with regulation 2(2) of the Mineral and Petroleum Resources Development Act, 2002 (28 of 2002), | provided that in respect of the requirements of regulation 2(2)(g) servitudes, the registration status of which is not known, are depicted according to information supplied by the Chief Surveyor-General. | PASA reference no | APPLICANT signature date | PROFESSIONAL AS Traughan at PLSO907 Registration No. PLSO907 | | signature | CAPE TOWN |
|--|--|---|--|---|--|--|--|---|---|--|--|--|--|--|--|---|-----------|---|
| | | | | | Figure Point Lattade Longitude Point Lattade Longitude Longitude Point Longitude L | NAT DATA: 28YD32ABAT? 28Y33ZABTE NAT DATA: 28YD33ABAT? 28Y33ZABTE NAT DATA: 28YD33ABAT; 28Y33ZABTE NAT DATA: 28YD33ABAT; 28Y33ZABTE NAT DATA: 28YD33ABAT; 28Y33ZABBTE | XX7 DAX7-9 SP00521795 SP35222.0007E XMB DAM-1 ZP0058.0475 ZP353.5771 XMB DAM-2 ZP0058.0475 ZP353.53571 XMB DAM-2 ZP0108.72087 ZP3525.05367E | 248 EN445 270093145475 247514501071 KAR EN445 270093145475 247514501215 KAR EN445 270093145475 247514501215 KAR EN445 270093145475 247514501215 FOR ANY | 29'00'97,0426'3 29'11'49.4680'3 29'12'16,7340'S 29'12'33.3768'S | X49 EX49-5 2013/02-432/5 2019/9-6,2281/°C X49 EX49-6 2012/51,1640/7 2019/9-0 X49 EX49-7 2012/37,27/97/5 3070001,3694"E | MAI DAGG | 200 200-1 1-1-1-1-1 1-1-1-1 | XXX DOSA;4 28 TOTAL SERVED: 28 TOT | 201 ESS-13 20172-04275 15 FORMALISTER USG 1854-13 201722-04275 15 FORMALISTER USG 1854-13 201722-04275 15 FORMALISTER USG 1854-13 201722-04275 15 FORMALISTER USG 1854-13 20172-04275 15 FORMALISTER USG 1854-13 2017 | RGS 1053-1 STRUMENTON STRUMENTS STRU | 252 CSC3 PWY 24 LOGS FSC CSC3 | | Date: 26 Sept 2018 |
| | | 12/3/346 | | | Lastbude Lingstrade 1272-43.8885° 257-527,4010°E 1772-236.33° 207-56.33.9205°E | 9:17:13.Mars 29:37:13.17:17:17:18:18:18:18:18:18:18:18:18:18:18:18:18: | | 0.51149.0737.5 2.5 50.0137.E 1971.59.5037.5 297979.6971.E 1971.59.69987.5 297373.504.E 1971.70.7379.7877.94847.E | 2912/99,1247 271974,6897E 2912/20,5917 271974,6837E 2912/42,6817 271974,78817E 2912/45,69577 271975,7877E | 19'.2729.516'S 29'40'B,0927'E 19'.275.2371'S 29'40'07,6109'E 19'.273.389'S 25'40'11.5397'E | 19174.6.6.6.2. 25-470.9.8.2.7.2.2.2.2.2.2.2.2.2.2.2.2.2.2.2.2.2 | 10.003.00.00.00.00.00.00.00.00.00.00.00.0 | 959/97/2006/57 2746/90.0277 959/97/2006/57 274/40.1277 970/90/90/27 274/40.1277 970/90/90/27 274/40.1277 970/90/90/90/90/90/90/90/90/90/90/90/90/90 | 2005.00.045 25.40%.7311.0 2005.00.045 25.40%.7311.0 2007.00.05.05.05.05.05.05.05.05.05.05.05.05. | | (9010).A813 281531.89101 | | Dwg: reg 2.2 plan er top158.dwg As |
| | : | Co-ordinate List | | | Figure Paint Latifice Longitude Etal Etal-23 25'00'56.27'0'5 28'41'46,063.7'E Etal Etal-23 25'00'56,264'5 28'41'56,068'7'E Etal Etal-25 25'00'69,685'7'5 28'41'90.3338'T | Ext. Ext. 25 #59071,2005 \$ #54,120,649.T Ext. Ext. 27 #50071,2005 \$ #54,120,649.T Ext. Ext. 27 #50071,2005 \$ #54,120,649.T Ext. Ext. 27 #50071,2007 \$ #54,120,649.T | DAZ DAZ-3 25971, EAST 2572, EAST 2 | DAZ DAZ-7 25 USCA1175 25 USCA1175 | DAY DAY | EM3 EM3-10 27.175.03377 27.407.8512°F EM3 EM3-10 77.175.8547°S 27.407.8512°F EM3 EM3-11 25.175.8787 27.407.3083°F | DAG DAG-22 DAG DAG-25 DAG DAG-25 DAG DAG-26 DAG- | Dec. | 004 004-55 004-104-105-105-105-105-105-105-105-105-105-105 | Dec Decorate Section Decorate Deco | 046 D0458 D1124581 P15 10587 046 D0459 D112451 P15 10587 046 D0454 D112451 P15 10591 046 D0454 D1125481 P15 047 D0 | 1.007 CA. 1.007 CA. 1.007 CA. CA. | | |
| | | | | | Signre Moint Littlinde Longklude EMO EMOS 25*10*38.035*5 28*38*055*16*E EMO EMOS 25*10*38.335*7 28*37*63.560*F EMO EMOS 25*10*38.335*7 28*37*63.560*F | EAGO ENGAGE 2570-000.000.000.000.000.000.000.000.000.0 | EMO EMPERATOR 25 12 THOUSTON S TO SERVICE TO | EAS BACK. 25 00 00 00 00 00 00 00 00 00 00 00 00 00 | 100 100-21 120-224-0275 120-22-02-02-02-02-02-02-02-02-02-02-02-0 | EAG EXACA 200911-452"S 293913.888"E EAG EXACA 20013-51"S 293912-688"E EAG EXACA 250913-019"S 293912-4938"E | 200 200.57 200.57.20.77 | 100 100.05 100. | DAI DAI-3 PREPAZSARS PREPAZSARS DE LA PR | Doi: 10.04.3 270944.1.097 284174.0688 Doi: 10.04 Doi: 3.04 284174.0688 Doi: 10.04 Doi: 3.04 284174.0688 Doi: 10.04 Doi: 3.04 D | COLUMN C | 2001-100-100-100-100-100-100-100-100-100 | | Findlender Burger and Volkmann Land Surveyors Ref: wgs84,cadfillas iognirhthrolon-shore 1+27.21 8845041 422 is 30 388 evan inceptage and inceptage is 1 to 120 18 er top 158 (plan conplication |

| Rhino Oil and Gas Exploration South Africa Ltd PLAN COMPRISING XX SHEETS DF AREAS FOR AN EXPLORATION RIGHT APPLICATION | ne Tigures delinee by the points AI to Ao and 61 to 610695 excluding the figures labled EX1 to EX77 represents 10066.98 square kilometres of land | and according to information supplied by the Chief Surveyor-General include all or part of 6042 farms in the provinces of Free State and KwaZulu-Matal, | 12 portions of un-surveyed State land in the province of KwaZuli-Natal, and Sportions of un-surveyed riverbed in the province of KwaZuli-Natal, | as per the accompanying lists, and for which application is made for a exploration right for petroleum in terms of section 79 of the Wineral and Petroleum Resources Development Act, 2002 (Act No. 28 of 2002). | Plan prepared in accordance with regulation 2(2) of the Mineral and Patroleum Resources Development Act, 2002 (28 of 2002), | provided that in respect of the requirements of regulation 2(2)(g) servitudes, the registration status of which is not known, are depicted according to information supplied by the Chief Surveyor-General. | PASA reference no | APPLICANT signature date | PROFESSIONAL 26 Sept 2018 LAND SHRVEYOR MB Straughan date Registration No. PLS0907 | | signature date | CHIEF EXECUTIVE OFFICER, PETROLEUM AGENCY SA, CAPE TOWN |
|--|---|--|--|--|--|---|--|--|--|--|----------------|--|
| | | New Luttert Loopings 20159 REPLICATE TOUR AND A SECTION AN | Table Tabl | 10.00 10.004 | 24.1 N. COLOR AND THE COLOR AN | 1 | | | Company Comp | PARTICIPATION STATISTICS (SPECIAL SPECIAL SPEC | | |
| | 12/3/346 | | ### ### ############################## | | ### 100 F 20 | ###################################### | 0.0016717 5.00050000 000000000000000000000000000 | ###################################### | TOTAL ALES TOTAL STATE BENDERATE STORYS LATT BENDERATE STORY LATT BENDERATE STORY LATT BENDERATE STORY LATT BENDERATE STORY LABOR B | RENEW PRES ROCKASSOCT | | |
| | Co-ordinate List | | | 5057 (2002) ATTACASTOR STREAM AND | | | | | | | | المحافظة المالية المحال المحالة المحال |
| | | | | 200 1954 2791138407 2791414807 279141807 279141 | | | | | | | | Friedender, Burger and Volvmann Land Streeyers |

| Rhino Oil and Gas Exploration South Africa Ltd | PLAN COMPRISING XX SHETS OF AREAS FOR AN EXPLORATION RIGHT APPLICATION | The figures defined by the points A1 to A6 and B1 to B10395 | excluding the figures labled EX1 to EX77 | represents 10065.98 square kilometres of land | and according to information supplied by the Chief Surveyor-General include all or part of | 6042 farms in the provinces of Free State and KwaZulu-Natal, | 12 portions of un-surveyed State land in the province of KwaZulu-Natal, and | 5 portions of un-surveyed riverbed in the province of KmaZulu-Natal, | as per the accompanying lists, and for which application is made for a exploration right for petroleum in terms of section 79 of the Wineral and Petroleum Resources Development Act, 2002 (Act No. 28 of 2002). | sheet 61 | Plan prepared in accordance with regulation 2(2) of the Mineral and Petroleum Resources Development Act, 2002 (28 of 2002), | provided that in respect of the requirements of regulation 2(2)(g) servitudes, the registration status of which is not known, are depicted according to information supplied by the Chief Surveyor-General. | PASA reference no | APPLICANT signature date | an 26 | . e | signature | SER PETROLEIN | CAPE TOWN |
|--|--|---|--|---|---|--|---|--|--|---|---|--|---|--|--|--|-----------|---------------|---|
| | | 12/3/346 | | | | | | | | | | COM COMPANY MATERIALISTS CONTINUED COMPANY CONTINUED CONTINUED | | | | | | | Revision: Date: 28 Sant 2018 |
| | | Co-ordinate List | | | Figure Point Latitude Langitude Edd Dx3-113 28*1,01.01.2042'S 38*23*05.51599*0 | ESS ESS-116 24'-115.689") 272'0'0.820" | R56 204-10 264-10-25-5 274-21-562-7 | EGS EGS-124 28-110-28-65 39-27-05-247-07-07-07-07-07-07-07-07-07-07-07-07-07 | DESCRIPTION PRINT ALGORITHM | EXSR EX64-135 20 ex133 109375 29 re013 807 E EX5R EX54-136 28 ex122 87305 29 re013 807 E EX5R EX54-137 28 ex133 72105 27 ex120 7657 E | 1000 1044-104 1144-114505 114-1145-1145-1145-1145-1145-1145-1145 | 155 155 155 155 155 155 155 155 155 155 | DOS DOS-153 APLYBLAGYS | 100 100-100 | DOS-106 DEVILATIONS DESIGNATION | 2568 2564-770 2474-2448-257 2457-2448-257 2568-270 256 | | | Nef: wgs84\cadfiles\ogs\rhino\cn-shore |
| | | | | | Figur Point Latitude Lengitude EDGS EXES 247997.2.1581"5 3972792.4318TE | DSS DCS-65 | DSS DSS-640 SEP-914.025-91 77777220467-1 DSS DSS-641 247998.32977 37777220467-1 DSS DSS-642 24798.52977 3777722047-1 DSS DSS-63 247997132077 3777520647-1 | 100 E004 20 20 20 20 20 20 20 20 20 20 20 20 20 | 204 1054-00 347595,6967 3777113847 205 105471 347595,6967 37577113847 205 105471 347595,6667 37577113847 205 105471 347595,6867 3757713847 205 105471 347595,6867 3757713947 205 105471 347595,6867 3757713947 205 20547 347595,687 3757713947 | EXSE EXSENS 287844,1685"S 257841,1782"E EXSE EXSENS 287841,3785"S 257841,1583"E EXSE EXSENT 287871,785"S 25781,5846"E | 1.000.02.02.02.02.02.02.02.02.02.02.02.02 | 1000 | D58 DD894 2449(4,6,502) 2755(4,6) | 100.00 1 | 1.0816.000.000.000.000.000.000.000.000.000.0 | DGS | | | Filedlaender, Burger and Volkmann Land Surveyors PO Box 154, Selenbosth, 7589. |

| Rhino Oil and Gas Exploration South Africa Ltd PLAN COMPRISING XX SHETS OF AREAS FOR AN EXPLORATION RIGHT APPLICATION The figures defined by the points A1 to A6 and B1 to B10695 | and according to information supplied by the Chief Surveyor-General include all or part of 6042 farms in the provinces of Free State and Kwazulu-Matal, 12 portions of un-surveyed state land in the province of Kwazulu-Matal, and 5 portions of un-surveyed riverbed in the province of Kwazulu-Matal, and 5 portions of un-surveyed riverbed in the province of Kwazulu-Matal, and 5 portions of un-surveyed riverbed in the province of Kwazulu-Matal, and 6 portions of un-surveyed riverbed in the province of Kwazulu-Matal, as per the accompanying lists, and for which application is section 79 of the Mineral and Petroleum Resources Devalopment Act, 2002 (Act No. 28 of 2002). 7 Plan prepared in accordance with regulation 2(2) of the Mineral and Petroleum Resources Devalopment Act, 2002 (28 of 2002). 7 Provided that in respect of the requirements of regulation 2(2)(g) servitudes, the regulation act, 2002 (28 which is not known, are depicted according to information supplied by the Chief Surveyor-General. 7 PASA reference no. 7 PASA reference no. 8 PAPLICANT Signature date 8 CS Sept 2018 1 LAND SURVEYOR MB Straughan date 8 Registration No. PLS0907 | Signature date CHIEF EXECUTIVE OFFICER, PETROLEUM AGENCY SA, |
|---|--|--|
| | Part | Date: 26 Sept 2018 |
| 12/3/346 | 1969 1964 1140-66 10-06-04 10-06-0 | 2.2 plan er top188.mg A3 Revision: |
| Co-ordinate List | Topic Perr | Peft wgg84/csofilesiogalthinolon-shore lespt 2018 er top158iplan compilation Dwg: reg 2. |
| | The | Friendleender, Burger and Volkmann Land Surveyors Per 1427 1885/004-1477 1895/004-14 |

| Rhino Oil and Gas Exploration South Africa Ltd PLAN COMPRISING XX SHEETS OF AREAS FOR AN EXPLORATION RIGHT APPLICATION The figures defined by the points A1 to A6 and B1 to B10695 | excluding the figures labled EX1 to EX77 represents 10066.98 square kilometres of land | and according to information supplied by the Chief Surveyor-General include all or part of Surveyor-General include all or part of Surveyor-General include all or part of Surveyor-General include all or provinces of Free State and KwaZulu-Matal, | 12 portions of un-surveyed State land in the province of KwaZulu-Natal, and Percentage KwaZulu-Natal, and Percentage S portions of un-surveyed riverbed in the province of KwaZulu-Natal, KwaZulu-Natal, | as per the accompanying lists, and for which application is made for a excloration right for pertoleum in terms of section 79 of the Mineral and Petroleum Resources Development Act, 2002 (Act No. 28 of 2002), specialists | Plan prepared in accordance with regulation 2(2) of the Mineral and Petroleum Resources Development Act, 2002 (28 of 2002), | provided that in respect of the requirements of sorganization 2(2)(g) servitudes, the regulation status of which is not known, are depicted according to information supplied by the Chief Surveyor-General. | PASA reference no | APPLICANT APPLICANT Signature date | PROFESSIONAL MS Straughan LAND SURVEYOR MB Straughan date ##9252888 | 1.665-56.4.6 | signature | CHIEF EXECUTIVE OFFICER, PETROLEUM AGENCY SA, |
|--|--|---|--|--|---|--|-------------------|------------------------------------|--|--------------|-----------|---|
| 12/3/346 | | | | DEG DEG-64 TRY STARLING PETCLASTRAT DEG-10 REVISION PETCLASTRAT DEG DEG-66 DEG-67 | | | | | | | | |
| Co-ordinate List | | | | COOR 155-550 157-14,14552 157-14,1452 157-14,1452 157-14,14522 157-14,14522 157-14,14522 157-14,14522 157-14,14522 157-14,14522 157-14,14522 157-14,14522 157- | | | | | | | | FREGIOUSE EUrge and Volensen Lend Surveyors Prediouse and volensen Lend Surveyors Byt: weet an entities on international serves |

| Rhino Oil and Gas Exploration South Africa Ltd | PLAN COMPRISING XX SHEETS OF AREAS FOR AN EXPLORATION RIGHT APPLICATION | The figures defined by the points A1 to A6 and B1 to B10695 | excluding the figures labled EX1 to EX77 | represents 10066.98 square kilometres of Land | and according to information supplied by the Chief Surveyor-General include all or part of | 6042 farms in the provinces of Free State and KweZulu-Natal, | 12 portions of un-surveyed State land in the province of KwaZulu-Natal, and | 5 portions of un-surveyed riverbed in the province of KwaZulu-Natal, | as per the accompanying lists, and for which application is made for a exploration right for petroleum in terms of section 79 of the Wineral and Petroleum Resources Development Act, 2002 (Act No. 28 of 2002). | sheet 64 | Plan prepared in accordance with regulation 2(2) of the Mineral and Petroleum Resources Development Act, 2002 (28 of 2002), | provided that in respect of the requirements of regulation 2(2)(g) servitudes, the registration status of which is not known, are depicted according to information supplied by the Chief Surveyor-General. | PASA reference no | APPLICANT signature date | | PROFESSIONAL MB Straughan date Registration No. PLS0907 | | signature date | CHIEF EXECUTIVE OFFICER, PETROLEUM AGENCY SA, | VATE TOWN |
|--|--|---|--|---|--|---|--|--|---|--|--|---|--|--|--|--|---|----------------|---|--|
| | 3 | 9 | | | Figure Point Latitude Longitude Stid Data-300 Internations of 4743,44111; | | | | | | | 1960 1964 1965 | | | | | | | | Date: 26 Sept 2018 |
| | | 12/3/346 | | | Figur Point Latitude Longhade Doo Door 18*32725.55999 As*4213.460°C | | | | | | | 100 100-300 2015-2016-2015 2016-2015-2016-2016-2016-2016-2016-2016-2016-2016 | | | | | | | | Dwg: reg 2.2 plan er tcp158.dwg A3 Revision: |
| | : | Co-ordinate List | | | Figure Peint Latitude Longlisco 1990 DSD0.230 AEVO.9.8905'S DS-0778.1.184-TE | DEG DEG-211 2F5478.1081.5 2F478.1465°E | Disc F160-235 20°478.00CKS 20°478.00CKS 20°478.00CKS Disc B040-210 20°478.00CKS 20°478.00CKS 20°478.00CKS Disc B040-210 20°478.00CKS 20°478.00CKS 20°478.00CKS Disc B040-210 20°478.00CKS 20°478.00CKS 20°478.00CKS | 2000 100,023 25°4000 2005°5. ENGO EXGRADA 200°500 200 | DAG DAG <td>ENGO ENGO-250 28*351.3528*3 29*46728.4527*E ENGO ENGO-25: 28*351.3921*9 29*46728.1556*E ENGO ENGO-25: 28*3351.3985*9 29*4672.8777E</td> <td> Fig. Dec. 25. 25.754.0337 27.472.0377 St. Dec. 25. 25.754.0337 27.472.1407 St. Dec. 25. 25.754.0337 27.472.1407 St. Dec. 25. 25.754.0337 27.472.1407 St. Dec. 25. 27.744.0337 27.472.1407 St. Dec. 25. 27.744.037 27.472.1407 St. Dec. 25. 27.744</td> <td>104 1960-1960 PSYSTAGES (2012) 1960-7 1960 1960-1960 PSYSTAGES (2012) 1960-7 1960 1960-1961 PSYSTAGES (2012) 1960-7 1960 1960-196 PSYSTAGES (2012) 1960-7 1960 1960-1960 1960-7 1960 1960-1960 1960-7 1960 1960-1960 1960-7 1960 1960-1960 1960-7 1960 1960 1960-7 1960 1960 1960-7 1960 1960 1960 1960 1960 1960 1960 1960</td> <td> DESCRIPTION DESCRIPTION </td> <td> 1200 </td> <td>BRGD 5346-2776 28*53-06.883.*2 28*46.13.18.87°E BRGD 5346-2779 28*53-06.932.*2 28*46.13.18.67°E BRGD 5346-279 28*53.06.6464*5 28*46.13.18.67°E BRGD 546-678.*2 28*46.18.67°E BRGD 546-678.*2 28*46.*2 28*</td> <td> 1560 1560, 281 2472/343,347 2476/313,127 1560 1560, 281 2473/343,347 2476/313,127 1560 1560, 281 2473/34,277 2476/31,230 1560 1560, 281 2473/34,277 2476/31,230 1560 1560, 281 2473/34,237 2476/31,230 1560 1560, 281 2473/34,237 2476/31,230 1560 1560, 281 2473/34,237 2476/31,230 1560 1560, 281 2473/34,237 2476/31,230 1560 1560, 281 2473/34,237 2476/31,230 1560 1560, 281 2473/34,237 2476/31,230 1560 1560, 281 2473/34,237 2476/31,230 1560 1560, 281 2473/34,23 2476/31,230 1560 1560, 281 2476/34,23 2476/34,23 1560 1560, 281 2476/34,23 2476/34,23 1560 1560, 281 2476/34,23 2476/34,23 1560 1560, 281 2476/34,23 1560 1560, 281 2476/34,23 2476/34,23 1560 1560, 281 2476/34,23 1560 1560 2476/34,23 1560 2476/34,23 1560 2476/34,23 1560 2476/34,23 1560 2476/34,23 1560 2476/34,23 1560 2476/34,23 1560 2476/34,23 1560 2476/34,23 1560 2476/34,23 1560 2476/34,23 1560 2476/34,23 1560 2476/34,23 1560 2476/34,23 1560 2476/34,23 1560 2476/34,23 1560 2476/34,23 1560 2476/34,23 1560 2476</td> <td>USO (2002-2017 14532-2019); 20045-13322-1 CROS (2002-2017 14532-2017); 20045-13322-1 CROS (2002-2017 14532-2017); 20045-13327-1</td> <td></td> <td></td> <td>Ref: wgs84\cadfiles\ogm\rhino\on-shore \sept 2018 or tcp158\plan compilation</td> | ENGO ENGO-250 28*351.3528*3 29*46728.4527*E ENGO ENGO-25: 28*351.3921*9 29*46728.1556*E ENGO ENGO-25: 28*3351.3985*9 29*4672.8777E | Fig. Dec. 25. 25.754.0337 27.472.0377 St. Dec. 25. 25.754.0337 27.472.1407 St. Dec. 25. 25.754.0337 27.472.1407 St. Dec. 25. 25.754.0337 27.472.1407 St. Dec. 25. 27.744.0337 27.472.1407 St. Dec. 25. 27.744.037 27.472.1407 St. Dec. 25. 27.744 | 104 1960-1960 PSYSTAGES (2012) 1960-7 1960 1960-1960 PSYSTAGES (2012) 1960-7 1960 1960-1961 PSYSTAGES (2012) 1960-7 1960 1960-196 PSYSTAGES (2012) 1960-7 1960 1960-1960 1960-7 1960 1960-1960 1960-7 1960 1960-1960 1960-7 1960 1960-1960 1960-7 1960 1960 1960-7 1960 1960 1960-7 1960 1960 1960 1960 1960 1960 1960 1960 | DESCRIPTION | 1200 | BRGD 5346-2776 28*53-06.883.*2 28*46.13.18.87°E BRGD 5346-2779 28*53-06.932.*2 28*46.13.18.67°E BRGD 5346-279 28*53.06.6464*5 28*46.13.18.67°E BRGD 546-678.*2 28*46.18.67°E BRGD 546-678.*2 28*46.*2 28* | 1560 1560, 281 2472/343,347 2476/313,127 1560 1560, 281 2473/343,347 2476/313,127 1560 1560, 281 2473/34,277 2476/31,230 1560 1560, 281 2473/34,277 2476/31,230 1560 1560, 281 2473/34,237 2476/31,230 1560 1560, 281 2473/34,237 2476/31,230 1560 1560, 281 2473/34,237 2476/31,230 1560 1560, 281 2473/34,237 2476/31,230 1560 1560, 281 2473/34,237 2476/31,230 1560 1560, 281 2473/34,237 2476/31,230 1560 1560, 281 2473/34,237 2476/31,230 1560 1560, 281 2473/34,23 2476/31,230 1560 1560, 281 2476/34,23 2476/34,23 1560 1560, 281 2476/34,23 2476/34,23 1560 1560, 281 2476/34,23 2476/34,23 1560 1560, 281 2476/34,23 1560 1560, 281 2476/34,23 2476/34,23 1560 1560, 281 2476/34,23 1560 1560 2476/34,23 1560 2476/34,23 1560 2476/34,23 1560 2476/34,23 1560 2476/34,23 1560 2476/34,23 1560 2476/34,23 1560 2476/34,23 1560 2476/34,23 1560 2476/34,23 1560 2476/34,23 1560 2476/34,23 1560 2476/34,23 1560 2476/34,23 1560 2476/34,23 1560 2476/34,23 1560 2476/34,23 1560 2476/34,23 1560 2476 | USO (2002-2017 14532-2019); 20045-13322-1 CROS (2002-2017 14532-2017); 20045-13322-1 CROS (2002-2017 14532-2017); 20045-13327-1 | | | Ref: wgs84\cadfiles\ogm\rhino\on-shore \sept 2018 or tcp158\plan compilation |
| | | | | | Figure Febre Lattacle Longitude Trigo DXOs.179 265-5470, 646.8°S 29-4735,277-96°E | BMG D39-117 28"5470,58037 28"4754,85537 BMG D39-117 28"5470,58137 28"4754,8887 BMG B160-174 28"5470,54137 28"4754,8887 BMG B160-174 28"5470,64137 28"47754,0105 BMG B160-174 28"5470,64137 28"54754,0105 BMG B160-174 28"5470,64137 28"54754,0105 BMG B160-174 28"5470,64137 28"54754,0105 BMG B160-174 28"5470,64137 28"54754,0105 BMG B160-174 28"5470,64137 28"5470,64137 BMG B160-174 28"5470,64137 28"5470,64137 BMG B160-174 28"5470,64137 28"5470,64137 BMG B160-174 28"5470,64137 28"5470,64137 BMG B160-174 28"5470,64137 BMG BMG BMG BMG | DXG ENG-175 28'54'00,3976"5 28'47'53,1307"E DXG ENG-175 28'54'00,40075 28'47'53,1307"E ENG ENG-175 28'54'00,4005"5 28'47'33,1307"E EXG ENG-176 28'54'00,4605"5 28'47'33,1307"E EXG ENG-176 28'54'00,46075 28'47'33,130"E EXG ENG-176 28'54'00,46075 EXG ENG-176 28'54'00,46075 28'47'33,130"E ENG-176 ENG-176 28'47'33'30"E ENG-176 ENG-176 28'47'33'30"E ENG-176 ENG-176 28'47'33'30"E ENG-176 ENG-176 28'47'33'30"E ENG- | EXG DEG-107 20°470.04075 20° | 2560 DOG-03 SE-STOLOGIUS 28-72-23-11; | 8060 8060-190 28°540'12869'5 28'47'54.3467'5 8060-191 28°540'13869'S 28'47'13869'S 28'57'13869'S 28'47'13869'S 28'47'13869'S 28'47'13869'S 28'47'13869'S 28'47'13869'S 28'47'13869'S 28'47'13869'S 28'47'13869'S 28'47'13869'S 28'57'10'57'57'10'S 28'57'10'S 28'57 | ENG DEE-3-23 ZENTELLEGE'S SENTS-LEGEN ENG DEE-3-23 ZENTELLEGE'S SENTS-LEGEN ENG DEE-3-23 ZENTELLEGEN | 1000 1000 | BAG CAGANT 28°5402,80415 S7°4735,60517 S7°4735,60517 | DEG DEG 212 TF-Y-FOLA-641" 30-VF-SA-0576" DEG DEG 213 TF-Y-FOLA-67" 20"VF-SA-0576" DEG DEG 214 TF-Y-FOLA-67" 20"VF-SA-0576" DEG DEG 217 TF-Y-SA-0576" 20"VF-SA-0576" DEG | EXIO EXGRESS 28'5403,789.1" 204757,008°E EXIO EXGRESS 28'5403,898" 204757,2185°E EXGR EXGRESS 28'5403,838" 25'4757,2185°E | DAG DAG | DEC DEC -22 22 23 24 25 25 25 25 25 25 25 | | | Friedlaender, Burger and Volkmann Land Surveyoxs PO Box 154, Stelenbosch, 7599. 1-27 21 8664024 1-27 21 887898 e-mail Info@fbveuruey co.za 156 |

| Rhino Oil and Gas Exploration South Africa Ltd | PLAN COMPRISING XX SHEETS OF AREAS FOR AN EXPLORATION RIGHT APPLICATION | The figures defined by the points A1 to A6 and B1 to B10695 | excluding the figures labled EX1 to EX77 | represents 10066.58 square kilometres of land | and according to information supplied by the Chief Surveyor-General include all or part of | 6042 farms in the provinces of Free State and Kwazulu-Natal, | 12 portions of un-surveyed State land in the province of KwaZulu-Natal, and | 5 portions of un-surveyed riverbed in the province of KwaZulu-Natal, | as per the accompanying lists, and for which application is made for a exploration right for petroleum in terms of section 79 of the Mineral and Petroleum Resources Development Act, 2002 (Act No. 28 of 2002). | shet 65 | Plan prepared in accordance with regulation 2(2) of the Mineral and Petroleum Resources Development Act, 2002 (28 of 2002), | provided that in respect of the requirements of regulation 2(2)(g) servitudes, the registration status of which is not known, are depicted according to information supplied by the Chief Surveyor-General. | PASA reference no | APPLICANT Signature Nate | 1 | No. PLS | | signature date | CHIEF EXECUTIVE OFFICER, PETROLEUM AGENCY SA, |
|--|--|---|--|---|---|--|---|--|--|---|--|--|---|--|--|--|--|----------------|---|
| | | | | | Point Lattode Languade Doog Except Point Lattode Languade Doog Except Point Lattode Languade Doog Except Lattode Languade Lattode Lattode | Dido Dido-552 287302.00275 287404.212076 Dido Dido-553 287302.00275 287404.212076 Dido Dido-554 287302.00275 287402.00276 Dido Dido-554 287402.00275 287402.00276 Dido Dido-554 287402.00276 287402.00276 Dido Dido-554 287402.00276 2874 | DOIG DAM-286 28°230_LR4GT 39°4646.537 DAM DAM-286 28°230_LR4GT 39°464.537° DAM DAM-280 28°330_LR4GT 39°464.537° DAM DAM-280 28°330_LR4GT 39°464.539° | EMA DEGLESOR 28°23'01,708'75 39°46'46,6500'7 END DEGLESOR 28°23'01,408'75 39°46'7,003'75 END DEGLESOR 28°23'01,408'55 39°46'7,003'75 END DEGLESOR 28°23'01,408'55 39°46'7,003'75 | 2000 100-000 27-200-00-175 27-200-00-1 | D60 D60-611 2673/39.813875 2876/93.3597 D60 D60-612 2673/39.61715 2876/93.53671 P610 P610-613 1879/95.61715 2876/93.53671 | 1860 1864-04 1855-05 1866-05 1867-05 | DAM DESCRIPTION DESCRIPT | DESCRIPTION DESCRIPTION DESCRIPTION | 200 200-601 201-200 | ENG SEM-689 26°72/86455175 27°84545517 27°87545527 ENG OEGG-640 28°22/8645317 27°87645287 27°87645287 ENG OEGG-641 28°22/8643107 28°8748287 | BEST BEST BEST BEST BEST BEST | DIGG DIGG-641 ZPT2754-1687 DIGG-55BT DIGG-55 | | Date: 26 Sept 2018 |
| | | 12/3/346 | | | | | | | 100 100 0.00 100 | | | 2015/2015/2015/2015/2015/2015/2015/2015/ | 25'53'04.61'05'5 25'06'44.30'5'5 25'53'04.61'05'5 25'06'44.30'80'E 28'53'04.67'25'5 25'06'44.30'80'E 28'53'04.67'25'5 25'06'44.30'80'E | 25.500,4.2375 25.000,4.23.505 25.500,4.2375 25.000,4.23.505 25.500,4.2375 25.000,4.23.505 25.500,4.2375 25.000,4.23.505 25.500,4.2375 25.000,4.23.505 25.500,4.2375 25.000,4.23.505 25.500,4.2375 25.000,4.23.505 25.500,4.2375 25.000,4.23.505 25.500,4.2375 25.000,4.23.505 25.500,4.2375 25.000,4.235 25.500,4.2375 25.000,4.235 25.500,4.2375 25.000,4.235 25.500,4.2375 25.000,4.235 25.500,4.2375 25.000,4.235 25.500,4.2375 25.000,4.235 25.500,4.2375 25.000,4.235 25.500,4.2375 25.000,4.235 25.500,4.2375 25.000,4.235 25.500,4.235 | 25.53.02.447.1°5 25.46.45.1937°E 25.53.02.3075°5 25.46.45.20.1°E 25.53.03.2375°5 25.46.45.20.4°E 28.53.03.1930°5 25.46.45.3357°E | Dist | TOTO DEBOONE 25/110/12/47 STWINGSAIRT THE RESOURCE 25/110/11/47 STWINGSAIRT THE RESOURCE 25/11 | | Berry and 2.5 plan as results and as |
| | | Co-ordinate List | | | | | | | | | | PAGE PAGE PAGE PAGE PAGE | | | | | - 1 | | Ref: WgB44cadfiles\uga\nhinoton-shore |
| | | | | | Figure Polet Lathode Longitude EGG Excel-410 287-3210,5887.5 27-4671,58387.E EXGO EXEG-6410 287-3210,5887.5 27-4671,58387.E | EXG Date-422 2875/10.2432* 276/20.00000 EXG Date-423 2875/10.2432* 276/20.00000 EXG Date-424 2875/10.2432* 276/20.00000 EXG Date-424 2875/10.00000 276/20.00000 | DRG DRG-416 BYSTOR,5977-8 BYSTOR,5978-8 DRG DRG-417 BYSTOR,5931-8 BYSTOR,598-6 DRG DRG-418 BYSTOR,5931-8 BYSTOR,598-6 DRG DRG-418 BYSTOR,5931-8 BYSTOR,4441-8 DRG DRG-418 BYSTOR,5937-8 BYSTOR,4441-8 | END DOG-13 ZEYNYALASYS SYGBALSHITE END DOG-13 ZEYNYALASYS SYGBALSHITE END DOG-13 ZEYNYALASYS SYGBALSHITE END DOG-13 ZEYNYALASYS SYGBALSHITE FOR DOG-13 ZEYNYALASYS SYGBALSHITE FOR DOG-14 ZEYNY | 12.000.000.000.000.000.000.000.000.000.0 | DNO DXXX-43. 23*SYBAGAYS 25*46*18.7711*2 DXO DXXX-43. 23*SYBAGASS*5 25*46*18.8349*2 DXXX DXXX-43. 23*SYBAGASS*5 25*46*18.8349*2 | DEC DEGL-MS METSTOCKER PERSONSHIET | 200 000-000-000-000-000-000-000-000-000- | DEG DEG-440 DESTRUMANT DEGENOLOGY | 2000 DEGRAMA 2007/2007/2007/2007/2007/2007/2007/2007 | 1.00 C. 100.00 C | 100 DOG-40 TX 310 S2004. 37 STATUS 31 STATUS 3 | DGG DEG-469 28'5308.3965' 39'46'24.325'C | | Friedlaander, Burger and Volkmann Land Surveyors Ref- 1-22 2 8864024 + 27 2 18884024 + 27 2 18884024 + 27 2 18884024 18 |

| Rhino Oil and Gas Exploration South Africa Ltd | PLAN COMPRISING XX SHEETS OF AREAS FOR AN EXPLORATION RIGHT APPLICATION | The figures defined by the points A1 to A6 and B1 to B10695 | excluding the figures labled EX1 to EX77 | represents 10066.98 square kilometres of land | and according to information supplied by the Chief Surveyor-General include all or part of | 6042 farms in the provinces of Free State and KwaZulu-Natal, | 12 portions of un-surveyed State land in the province of KwaZulu-Natal, and | 5 portions of un-surveyed riverbed in the province of KwaZulu-Natal, | as per the accompanying lists, and for which application is made for a exploration right for petroleum in terms of section 79 of the Mineral and Petroleum Resources Development Act, 2002 (Act No. 28 of 2002). | sheet 66 | Plan prepared in accordance with regulation 2(2) of the Mineral and Petroleum Resources Development Act, 2002 (28 of 2002), | provided that in respect of the requirements of regulation 2(2)(g) servitudes, the registration status of which is not known, are depicted according to information supplied by the Chief Surveyor-General. | PASA reference no. | | signature date | PROFESSIONAL AMB Straughan date Registration No. PLS0907 | | signature | CHIEF EXECUTIVE OFFICER, PETROLEUM AGENCY SA, | NWO JANA |
|--|--|---|--|---|---|---|--|--|--|--|--|--|--|--|---|--|--|-----------|---|---|
| 0 | | | | | Figure Point Latitude Longlade DSG DSG-020 2852140.7714*5 2894734.722*E | DND DMO-BBS 28TS-240,05447 28T-241,918.09Te PNG DEG-0422 28TS-240,2445 28T-241,918.09Te EMG DGG-053 28TS-240,2445 28T-241,918.09Te DGG DGG-054 28TS-240,242.03 28T-471,418.09Te | DEG DEG-150 20-22-20-20-20-20-20-20-20-20-20-20-20-2 | CONT. UNIVERSITY SECTION SECTI | 150 150-144 1575/150/157 157 | DIGO DIGO-856 2672.96.24805 75-0744.9127E DIGO DIGO-853 2672.96.05665 28-0734.9107E DIGO DIGO-853 2672.96.75661 28-0734.9107E | 100 100. | 100 100-000 100-0000 100- | DEC. DEC. SER. SER. SER. SER. SER. SER. SER. SER | 000 00047 00110095 001100005 000 00047 00110095 001100005 000 00047 00110095 001100005 000 00047 00110095 001100005 000 00047 00110095 001100005 | EAGO EMO-679 2672731-30017 28*47735.00607 EAGO EMO-679 36*5713.2007 \$ \$ \$ \$ \$ \$ \$ \$ \$ \$ \$ \$ \$ \$ \$ \$ \$ \$ | March Marc | 000 000-000-000 000-000-000-000-000-000 | | | Date: 26 Sept 2018 |
| | 10/2/3/6 | 040/0/21 | | | Longkude 4719.4283 | 4719.554°E 4719.7845°E 4719.7845°E | 4770 1300°E 4770 1318°E 4770 5118°E 4770 5118°E | 4771.074°E 4771.074°E 4771.776°E | 4772,2245'E 4772,2385'E 4772,385'E 4773,393'E 4773,2933'E | 4773.5651°E 4773.9116°E 4774.1215°E | *4.724.613TE *4.724.613TE *4.725.1690'E *4.725.1809'E | | 747.28.05.40°E 747.28.53.54°E 747.28.73.64°E | 74728,303 C 74728,3031 E 74728,4830 E 74728,783,783 E | 7*4730.0269°E | 74730,4335° 74730,5337° 74731,465° 74731,463° 74731,4337° 74731,4337° | 0.00 0.000-0.000 0 | | | DMG: reg 2.2 plan er top158.dMg A3 Revision: |
| | tai Laterilate | CO-Olumate List | | | | | | | | | | THE STATE OF | | | | | | | | |
| | | | | | Rgure Point Lathiche Longitude DIO Exto-650 28*275,020073 22*46.58.0303°E | 10.60 10.00-653 27°5754.7545 27°465.6323.8° 10.00 | DRG PRO-655 2457542,08675 274657,13167 DRG DRG-658 PSYS,44,04697 274457,32077 DRG DRG-657 275754,131675 274657,346977 DRG DRG-658 275754,131675 274657,346977 | DEGO DEGO-655 DESCENSION DEGO-750 | DNO DNO-400 DNO-400 | EKGO EXGNATO 28*52.51.04515 23*4653.0369°E EKGO EXGNATO 28*52.31.04515 23*453.2255°E EKGO EXGNATO 28*52.51.0555 23*4653.4666°E | 566 566-575 37573,3342,7 37453,5347 568 566-575 37572,3462 37453,53967 569 566-575 37572,3463 37476,3397 560 566-575 37572,543 37476,3397 560 566-575 37572,543 37476,3397 576 566-575 37572,543 37476,3397 576 566-575 37572,543 37476,3397 576 566-575 37572,543 37476,3397 576 566-575 37572,543 37476,3397 576 576-575 37572,543 37476,3397 576 576-575 37572,543 37476,3397 576 576-575 37572,543 37476,3397 576 576-575 37572,543 37476,3397 576 576-575 37572,543 37476,3397 576 576-575 37572,543 576 576-575 37572,543 37476,3397 576 576-575 37572,543 37476,3397 576 576-575 37572,543 37476,3397 576 576-575 37572,543 37476,3397 576 576-575 37572,543 37476,3397 576 576-575 37572,543 37476,3397 576 576-575 37572,543 37476,3397 576 576-575 37572,543 37476,3397 576 576 37572,543 37572,543 576 576 37572,543 37572,543 576 576 37572,543 37572,543 576 576 37572,543 37572,543 576 576 37572,543 37572,543 576 576 37572,543 37572,543 576 576 37572,543 37572,543 576 576 37572,543 37572,543 576 576 37572,543 37572,543 576 576 37572,543 37572,543 576 576 37572,543 37572,543 576 576 37572,543 37572,543 576 576 37572,543 37572,543 576 576 37572,543 37572,543 576 576 37572,543 37572,543 576 576 37572,543 37572,543 37572,543 576 576 37572,543 37572,543 37572,543 576 576 37572,543 37572,543 37572,543 576 576 37572,543 37572,543 37572,543 576 576 37572,543 37572,543 576 576 37572,543 37572,543 37572,543 576 576 37572,543 37572,543 37572,543 576 576 37572,543 37572,543 37572,543 576 576 37572,543 37572,543 37572,543 576 576 37572,543 37572,543 37572,543 576 | 006 006-00 007521-001 00702-001 | 2000 260-449 28772.03.18.5 287702.03.18.5 2000 260-489 28757.03.18.5 287702.43.17.5 2000 260-489 28757.03.18.5 287702.43.17.5 2000 260-489 28757.03.18.5 287702.43.17.5 2000 260-489 28757.04.18.7 287702.18.1 2000 260-489 28757.04.18.7 287702.18.1 2000 260-489 28757.04.18.7 287702.18.1 2000 260-489 28757.04.18.7 287702.18.1 2000 260-489 28757.04.18.7 287702.18.1 2000 260-489 28757.04.18.7 287702.18.1 2000 260-489 28757.04.18.7 287702.18.1 2000 260-489 28757.04.18.7 287702.18.1 2000 260-489 28757.04.18.7 287702.18.1 2000 260-489 28757.04.18.7 287702.18.1 2000 260-489 28757.04.18.7 287702.18.1 2000 260-489 28757.04.18.7 287702.18.1 2000 260-489 28757.04.18.7 287702.18.1 2000 260-489 28757.04.18.7 287702.18.1 2000 260-489 28757.04.18.7 287702.18.1 2000 260-489 28757.04.18.7 287702.18.1 2000 260-489 28757.04.18.1 287702.18.1 2000 260-489 28757.04.18.1 287702.18.1 2000 260-489 287702.18.1 287702.18.1 2000 260-489 287702.18.1 287702.18.1 2000 260-489 287702.18.1 287702.18.1 2000 260-489 287702.18.1 287702.18.1 2000 260-489 287702.18.1 287702.18.1 2000 260-489 287702.18.1 287702.18.1 2000 260-489 287702.18.1 287702.18.1 2000 260-489 287702.18.1 287702.18.1 2000 260-489 287702.18.1 287702.18.1 2000 260-489 260-489 287702.18.1 2000 260-489 260-489 260-489 260-489 2000 260-489 260-489 260-489 260-489 260-489 2000 260-489 260 | 100 100-000 1857-000 197-1000 197- | EXISO EXCO-696 28*52*48.48281°S 28*4779.6.6447°E. EXISO EXGO-699 28*52*48.4422°S 28*4770.7463°E. | BEO BEON ON BEST AND STREET SPETCHASING | DEG DEG-700 28°5'4'-75,000'5 28°7'-75,500'5 DEG DEG-700 28°5'-75,500'5 DEG DEG-700 28° | | | Friedfeender, Burger and Volfermann Land Suneyovs Po Den, 1920, Sollienbech, 7559 1-427, 1886200, Lary 21, 8153335 evenal intogensuney.co.xx Isept. 2018 ev. ctp1581 p.l.on onept.lat.lon |

| Rhino Oil and Gas Exploration South Africa Ltd | PLAN COMPRISING XX SHEETS OF AREAS FOR AN EXPLORATION RIGHT APPLICATION | The figures defined by the points A1 to A6 and B1 to B10695 | excluding the figures labled EX1 to EX77 | represents 10066.98 square kilometres of land | and according to information supplied by the Chief Surveyor-General include all or part of | 6042 farms in the provinces of Free State and KwaZulu-Natal, | 12 portions of un-surveyed State land in the province of KwaZulu-Natal, and | 5 portions of un-surveyed riverbed in the province of KwaZulu-Natal, | as per the accompanying lists, and for which application is made for a exploration right for petroleum in terms of section 79 of the Mineral and Petroleum Resources Development Act, 2002 (Act No. 28 of 2002). | sheet 67 | Plan prepared in accordance with regulation 2(2) of the Mineral and Petroleum Resources Development Act, 2002 (28 of 2002). | provided that in respect of the requirements of regulation 2(2)(g) servitudes, the registration status of which is not known, are depicted according to information supplied by the Chief Surveyor-General. | PASA reference no | APPLICANT signature date | PROFESSIONAL ABOVERSOR NB Straughan date Registration No. PLS0907 | signature date | CHIEF EXECUTIVE OFFICER, PETROLEUM AGENCY SA, | CAPE DWN |
|--|---|---|--|---|---|--|---|--|--|----------|---|---|-------------------|--------------------------|--|----------------|---|--|
| | 20101016 | 0,0,0,0 | | | | | | | | | | | | | 100 | | | ion: Date: 26 Sept 2018 |
| | **** ******************************* | | | | | | | | | | | | | | 1.000 1.00 | | | Revision Revision Dwg: reg 2.2 plan ar tcp158.dwg A3 Revision: |
| | Š | | | | | | | | | | | | | | 1000 000-000-000 000-000-000-000-000-00 | | | Finedlendist Burge and Vekamen Land Surveyons Ref: wgs4\cadfiles\ugantum\nita\ugant |

| Rhino Oil and Gas Exploration South Africa Ltd | PLAN COMPRISING XX SHEETS OF AREAS FOR AN EXPLORATION RIGHT APPLICATION | The figures defined by the paints A1 to A6 and B1 to B10695 | excluding the figures labled EX1 to EX77 | represents 10066.98 square Kilometres of Land | and according to information supplied by the Chief Surveyor-General include all or part of | 6042 farms in the provinces of Free State and KwaZulu-Matal, | 12 portions of un-surveyed State land in the province of KwaZulu-Natel, and | 5 portions of un-surveyed riverbed in the province of KwaZulu-Natal, | as per the accompanying lists, and for which application is made for a exploration right for petrolaum in terms of section 79 of the Mineral and Petrolaum Resources Development Act, 2002 (Act No. 28 of 2002). | sheet 68 | Plan prepared in accordance with regulation 2(2) of the Mineral and Petroleum Resources Development Act, 2002 (28 of 2002), | provided that in respect of the requirements of regulation $2(2)/(g)$ servitudes, the registration status of which is not known, are depicted according to information supplied by the Chief Surveyor-General. | PASA reference no. | APPLICANT signature date | | PROFESSIONAL 10 26 Sept 2018 LAND SURVEYOR MB Straughan date Registration No. PLS0907 | | signature | CHIEF EXECUTIVE OFFICER, PETROLEUM AGENCY SA, | |
|--|--|---|--|---|--|--|--|---|--|--|--|--|--|--|--|--|--|-----------|---|---|
| | | | | | ure Point Leditude Longtude RO DSR6-1310 20°5371.052578 20°4754.08612°E RO DSR6-1311 20°5271.05758 20°4754.08612°E RO DSR6-1311 20°527.18757 20°57.08778 | 90 EMB-LILA 1873/12.4625° 1947/54.604.T. 90 EMB-LILA 1873/12.463° 1947/54.497°E 90 EMB-LILA 1873/12.463° 1947/54.497°E 90 EMB-LILA 1873/12.163° 1947/54.497°E | 00 00 00 00 00 00 00 0 | 56 E466-132 20*331.8600'S 20*373.650'T 150 E460-132 20*372.1650'S 20*4733.890'T 150 E460-123 20*372.4550'S 20*4733.890'T 150 E460-123 20*372.4556T'S 20*4733.890'T | 100 | 460 EXCOLUSION REFERENCES SERVICES SERV | March Marc | TODE TODE TODE TODE | March | | X60 ENGAL366 78:573.7867'S 20'4751,4771'E X60 ENGAL367 28'58'31.4527'S 29'47'51.509'E X61 ENGAL 28'13'39.7737'S 29'47'51.509'E | March Marc | 200 200 18 27 12 18 57 1 18 27 1 1 | | | Date: 26 Sept 2018 |
| | 12/3/346 | ! ! | | | | | | | | | | 100 | | | | | | | | |
| | Co-ordinate List | | | | | | | | | | | 100 | | | | | | | | |
| | | | | | Reure Point Latitude Longibude DSG DXG-1.30 28727-86.014-7 29-47-19.796-7 EKIO DXG-1.31 28-575-86.216-7 39-47-78-94.27-7 | HIGO DOGS 25 25-25-25-25 25-25-25-25-25-25-25-25-25-25-25-25-25-2 | EGG 100-1137 28-52-50-55-5 28-47-50-50-5 EGG 100-1138 28-52-50-68-5 28-47-50-50-5 EGG 100-1138 28-52-51-51-52 28-47-50-50-5 EGG 100-1138 28-52-51-51-52 28-47-50-50-5 EGG 100-1138 28-52-51-51-52 28-47-50-50-5 EGG 100-1138 28-52-52-51-51-52 28-47-50-50-5 EGG 100-1138 28-52-52-51-51-52 28-47-50-50-5 EGG 100-1138 28-52-52-51-51-52 EGG 100-1138 28-52-52-51-52 EGG 100-1138 28-52-52-51-52 EGG 100-1138 28-52-52-52-52 EGG 100-1138 28-52-52-52 EGG 100-1138 28-52-52 EGG 100-1138 28-52 EGG 100-1138 28-52-52 EGG 100-1138 28-52 EGG 100-113 | DR00 DEG-13.42 28°X257.538E'S 38°47'90.602E'E DR0 DEG-13.42 28°X29.57.734'S 28°47'90.6085'E DR0 DEG-13.42 28°X29.6038'S 28°47'20.6085'E DR0 DEG-13.44 28°X29.6038'S 28°47'20.6085'E DR0 DEG-13.44 28°X29.6038'S 28°47'20.608'E DR0 DEG-13.44 28°X29.6038'S 28°47'20.608'E | DECORPTION DESCRIPTION D | DGG CCGA1151 2815790,09975 294751,39651 EGG ECGA1152 2815790,09975 294751,955916 EGG ECGA1153 2815790,20175 294751,063116 | 100-115-3 20 00010-1 20 00010-1 1 1 1 1 1 1 1 1 1 1 1 1 1 1 1 | 100 10001161 100 | DEG DEG-LID 25-30, 200-50 20-30, 200-50 20-30, 200-50 20-30, 200-50 20-30, 200-50 20-30, 200-50 20-30, 200-50 20-30, 200-50 20-30, 200-50 20-30, 200-50 20-30, 200-50 20-30, 200-50 20-30, 20 | 0.00 0.00-1173 0.00-1174 0.00-1174 0.00-1175 | EXRO-1179 IN STATUTORS 24 F3LFORT | TOWN DOCUSTER TANKS TANKS TANKS TANKS | EKO DRAJIB ZETSUKATIZIY ZYATSOJANIY EKO EKOJIB ZETSUKATIZIY ZYATSOJANIY | | disender, Burser and Vokmann Land Surveyors | Prepagnitum, burger and virkinging Land Surveyors Ref: wgs84\cadfiles\con\chi\nline\con-shore |

| Rhino Oil and Gas Exploration South Africa Ltd | PLAN COMPRISING XX SHEETS OF AREAS FOR AN EXPLORATION RIGHT APPLICATION | The figures defined by the points A1 to A6 and B1 to B10895 | excluding the figures labled EX1 to EX77 | represents 10066.98 square kilometres of land | and according to information supplied by the Chief | 553 Participants 6042 farms in the provinces of Free State and States and KwaZulu-Natal, KwaZulu-Natal, | 12 portions of un-surveyed State land in the province of ST armstars (WaZulu-Nata), and ST armstars (ST armstars) | The structure of portions of un-surveyed riverbed in the province of KwaZulu-Natal, KwaZulu-Natal, | As per the accompanying lists, and for which application is not accompanying lists, and for which application is not accompanying lists, and for which application is not accompanied. Section 78 of the Mineral and Petroleum Resources Development Act, 2002 (Act No. 28 of 2002). | | | regulation 2(2)(g) servitudes, which is not known, are depict supplied by the Chief Surveyon | S pringulate PASA reference no. Passansare PASA reference no. | APPLISANT | | PROFESSIONAL 26 Sept 2018 Strangement Sept 2018 Sept 201 | 100 | signature date | CHIEF EXECUTIVE DEFICER DETROIT AGENCY SA |
|--|---|---|--|---|--|--|---|--|---|--|--|--|--|---|--|--|--|----------------|---|
| | 300000 | 12/3/346 | | | | | | | 71179.28657° 7179.28657° 7179.28687° 7178.28687° | | 250 DRS-124 Marke agency Mar | | | | 8 8 8 | | DGB-46 SECULATION SUPERIOR SEGULATION SECULATION SECURATION SECURATIO | | |
| | Co-ordinate List | CO-OLONIAGE LIST | | | Figure Poles Lathade Longhade | Color Colo | 100 | DAG DAG-60 15 4713.61775 372/04/18031" DAG DAG-54 18 44713.60575 272/04.2551" DAG DAG-65 18 44713.60575 272/04.2551" DAG DAG-66 18 4474.151375 272/04.41061" | 059 056-4 THE | EXES EXEST.71 28"440"LESS" 23"74376897" EXES EXES TO THE FOLLOWING THE FOLIOWING THE FOLLOWING THE FOLLOWING THE FOLLOWING THE FOLLOWING THE FOLIOWING THE F | 14 16 16 16 17 17 17 17 17 | DRS-10 D | UAM UAM | EMB MODAY THE MARTHY THE | EXCR. EXCR. 12 - 12 - 12 - 12 - 12 - 12 - 12 - 12 | Control Cont | DESISTANCE SECULTURANCES SECULDOS SECUEDADOS SECUE | | |
| | | | | | Figure Point Lathace Longmuce Fig. Biol. 2 281314 EGTTS, 2727813 20455 | DEG DEG.3 27-31-64-547°5 27-21-54-646-65 DEG.3 DEG.4 28-37-31-39-7°5 27-21-5-38-37-66-7 DEG.5 DEG.5 28-37-38-38-34-7°5 27-21-5-38-37-7 DEG.5 DEG.5 DEG.5 27-21-5-38-38-37-7 DEG.5 | DEG DEG | DKG DKG-11 28°3404.15607 20°250.22871 DKG DKG-1 28°403.40275 22°214.445077 DKG DKG-2 28°40.445077 29°214.445077 DKG DKG-2 28°40.445077 29°214.445077 | 100 100 | FM3 EM3-13 28-4315.76cm's 2731151.85s/4". FM3 EM3-12 28-4315.8620"s 2731151.85s/4". FM3 EM3-13 28-4315.6460"s 26-1152.515716. | 2043 200-54. \$18-473-\$48. \$18-27-\$48. \$18-47-\$48. \$18-27-\$48 | D46 D50.21 D71.04.0074 D71.04.0074 D72.04.0074 | 1000 1000-101 10 | 2012 2013 2014 2014 2014 2014 2014 2015 2014 2015 2014 2015 2014 2015 2014 2015 | EMS EMS-46 AN 4400,1559 S SY2721,638 EMS EMS-46 AN 4400,1559 SW2721,638 EMS-46 AN 440,633 AN 471,138,471 EMS-471,138,471 EMS-471,138,471 AN 440,633 AN 471,138,471 AN 471,138,471 AN 471,138,471 AN 471,138,471 AN 471,138,471 | Dig Digs-42 SPHWILLIBM; SPTITIMOME | 200 200.00 21 44.00.200.00 27 11 11.00.00 200.00 200.00 21 44.00.200.00 27 11.00.200.00 27 11.00.200.00 200.00 27 14.00.200.00 27 14 | | |

| Co-ordinate List | Rhino Oil and Gas Exploration South Africa Ltd | PLAN COMPRISING XX SHEETS OF AREAS FOR AN EXPLORATION RIGHT APPLICATION | The figures defined by the points A1 to A6 and B1 to B10695 | excluding the figures labled EX1 to EX77 | represents 10066.98 square kilometres of land | and according to information supplied by the Chief Surveyor-General include all or part of | 6042 farms in the provinces of Free State and KwaZulu-Watal, | 12 portions of un-surveyed State land in the province of KwaZulu-Natal, and | S portions of un-surveyed riverbed in the province of KwaZulu-Natal, | as per the accompanying lists, and for which application is made for a exploration right for petroleum in terms of section 79 of the Wineral and Petroleum Resources Pevalopment Act, 2002 (Act No. 28 of 2002). | sheet 71 | Plan prepared in accordance with regulation 2(2) of the Mineral and Petroleum Resources Development Act, 2002 (28 of 2002), | provided that in respect of the requirements of regulation 2(2)(g) servitudes, the registration status of which is not known, are depicted according to information supplied by the Chief Surveyor-General. | PASA reference no. | APPLICANT signature date | PROFESSIONAL ABSTRAUGHAN CASE 2018 LAND SURVEYOR MB Straughan date Registration No. PLS0907 | | signature | CHIEF EXECUTIVE OFFICER, PETROLEUM AGENCY SA, |
|--|--|--|---|--|--|---|--|---|--|--|--|---|--|--|--------------------------|---|---|-----------|---|
| TAGESTANA LAGGESTANA LAGGEST | | | 12/3/346 | | A STATE OF THE PERSON NAMED IN COLUMN TO STATE OF THE PER | Seminas Point Them Point | 603 803-5 603 103-4 603 603-5 | EXT3 EXT3-EXT3-EXT3-EXT3-EXT3-EXT3-EXT3-EXT3- | EXTR EXTR-12 EXTR EXTR-12 EXTR EXTR-13 EXTR EXTR-13 | DOTA EXTRA SECTION OF THE PROPERTY OF THE PROP | 603 603-31 2002-6319-7 603 603-32 2002-04859-7 603 603-33 2007-43199-7 | 9445,1201 L DOT DOTS TOTOGRAPHS 9445,1202 DOT DOTS TOTOGRAPHS | DOT DOTS D | 6773 6773-40 2017/00/15/9 6773 6773-40 2017/00/13/9 6773 6773-41 2017/00/13/15/9 6773 6773-41 2017/00/13/15/9 6773 6773-41 2017/00/13/15/9 | CO | D077 D0750 SYNUTISSENSY | DOT RETESS INVESTIGATIONS DOTS GET-SG INVESTIGATION DOTS GET-SG INVESTIGATION DOTS GET-SG INVESTIGATION | | |
| | | | So-ordinate List | | | Lathrody | DCT DCT-91 DCT DCT-94 DCT DCT-94 | EXT. EXT. EXT. EXT. EXT. EXT. EXT. EXT. | ECT ECT-103 101-103 101-103 103 103 103 103 103 103 103 103 103 | 1011-124 1243 011-124 1243 011-124 1243 021-124 1243 021-124 1243 021-124 1243 | ECT ECC1.13 | 811-170 100 811-170 100 811-170 100 110-170 100 | | | | | DOTS DOTS STOTISSISSISSISSISSISSISSISSISSISSISSISSISS | | |

| Philosophy designation Position (44) | PLAN COMPRISING XX SHEETS OF AREAS FOR AN EXPLORATION RIGHT APPLICATION | The figures defined by the points A1 to A6 and B1 to B10895 | excluding the figures labled EX1 to EX77 | represents 10085.98 square Kilomatres of Land | and according to information supplied by the Chief Surveyor-General include all or part of | 6042 farms in the provinces of Free State and KwaZulu-Natal, | 12 portions of un-surveyed State land in the province of KwaZulu-Natal, and | 5 portions of un-surveyed riverbed in the province of KwaZulu-Natal, | as per the accompanying lists, and for which application is made for a exploration right for petroleum in terms of section 79 of the Wineral and Petroleum Resources Development Act, 2002 (Act No. 28 of 2002). | sheet 72 | Plan prepared in accordance with regulation 2(2) of the Mineral and Petroleum Resources Development Act, 2002 (28 of 2002). | provided that in respect of the requirements of regulation 2(2)(g) servitudes, the registration status of which is not known, are depicted according to information supplied by the Chief Surveyor-General. | PASA reference no | APPLICANT signature date | | PROFESSIONAL CONTRACTOR SEPENT 2018 LAND SURVEYOR MB Straughan date Registration No. PLS0907 | | signature date | CHIEF EXECUTIVE OFFICER, PETROLEUM AGENCY SA, |
|--------------------------------------|---|---|--|---|--|--|---|---|--|---|--|--|--|---|--|--|--|----------------|---|
| | | 10131346 | 040/075 | | | ### STATE | #12708.4545"S #72708.7300"S #72709.0054"S | BYTO BYTO BYTO BYTO BYTO | ### 2004.04.51.0. 2019.04.05.50.C ### 2019.01.21.T 2019.04.02.0.T ### 2019.01.21.T 2019.04.02.T ### 2019.01.21.T 2019.04.03.00.C ### 2019.01.21.T 2019.04.03.00.C | 163073 253° 253° 355° 355° 355° 355° 355° 355 | CONTROL CONT | ### 1779 GOOD SECURE COLUMN COLUM | ### DAYS ### 2570-44 ### 2570-44 ### 2570-45845 ### 2570-4584 ### 2570-6 | 8077 8077-3 285390,2805 8077 8077-3 285390,2805 8077 8077-4 285931,2405 8077 8077-5 28531,0805 8077 8077-6 28593,0805 | 287974.41777 265192.28651 BG77 EK77.7 287954.99577 287133.46901 BG77 EK77.9 287954.55987 287132.286611 BG77 EK77.1 | 100.000 | ### 100 10 | | |
| | | \$2: \(\cdot | כס-טוווומופ בואו | | ۋار | 25 V2 17.3388° 5 29°47'0.2508° 2. 25°12'17.7408° 5 29°47'20.5639° 2. 25°10'26.4407° 5 29°18'25' 15°18' 29°18' 29°18' 29°18' 29°18' 20°1 | 26.7056.09225 27.7051.15125 25.7055.17525 25.7055.09225 27.7051.15125 25.7055.7213 25.7055.7055.7055.7055.7055.7055.7055.70 | 22705E.03675 257527.13257; 227205E.88057 257626.92841; 227205E.286575 2576725.03657; 227205E.286575 2576725.04677; | | ### ### ### ### ### ### ### ### ### ## | THE COLUMN OF PERCHANICS CONTROL CONTROL | ACCORDANCE ACC | EXTS. EXTS.21. ASTRONAUSYS. EXESTS.02. ASTRONAUSYS. EXESTS.02. ASTRONAUSYS. EXESTS.02. ASTRONAUSYS. ASTRONAUSYS. ASTRONAUSYS. ASTRONAUSYS. ASTRONAUSYS. ASTRUMAUSYS. | 2015 207-96. X TAYRA LAGOS 2015 2015 2015 2015 207-50. X TAYRA LAGOS 2015 2015 2015 2015 207-50. X TAYRA LAGOS 2015 2015 2015 2015 207-50. X TAYRA LAGOS 2015 2015 2015 2016 207-50. X TAYRA LAGOS 2015 2015 2015 2017 2017 2017 2015 2015 2015 2015 2015 2017 2017 2015 2015 2015 2015 2015 2015 2015 2015 | BOS BOS-42 187918-12255 2855/42A.130°E BOS BOS-4 187918-1255 2855/42A.00°E BOS BOS-4 187918-1255 2855/42-086°E BOS BOS-4 187918-1860°S 2855/43-086°E | 10.00 10.0 | | | Friedlender, Burger and Volkmann Land Surveyors |

| Rhino Oil and Gas Exploration South Africa Ltd | PLAN COMPRISING XX SHEETS OF AREAS FOR AN EXFLORATION RIGHT APPLICATION | The figures defined by the points A1 to A6 and B1 to B10895 | excluding the figures labled EX1 to EX77 | represents 10066.98 square kilometres of Land | and according to information supplied by the Chief Surveyor-General include all or part of | 6042 farms in the provinces of Frae State and KwaZulu-Natal, | 12 portions of un-surveyed State land in the province of KwaZulu-Natal, and | 5 portions of un-surveyed riverbed in the province of KwaZulu-Natal, | as per the accompanying lists, and for which application is made for a exploration right for petroleum in terms of section 79 of the Mineral and Petroleum Resources Development Act, 2002 (Act No. 28 of 2002). | sheet 73 | Plan prepared in accordance with regulation 2(2) of the Mineral and Petroleum Resources Development Act, 2002 (28 of 2002). | provided that in respect of the requirements of regulation 2(2)(g) servitudes, the registration status of which is not known, are depicted according to information supplied by the Chief Surveyor-General. | PASA reference no | APPLICANT signature date | PROFESSIONAL TO 26 Sept 2018 LAND SURVEYOR MB Straughan date Registration No. PLSOSO77 | signature | CER, PETROLEUM | |
|--|---|---|--|---|--|--|--|--|--|--|--|---|---|--|---|-----------|---|--|
| | | | 46 | | | | | | | | | | | | | | | Date: 26 Sept 2018 |
| | | | 12/3/346 | | | | w w w w | P | | ا اساس | | | | | | | | Revision: |
| | | | Co-ordinate List | | | Figure Peint Lattade Longitude EUT E | E077.23 2853.47.03627 E077.23 2853.47.43945 E077.34 2853.47.13455 E077.55 2853.47.13455 | EXT DET-36 28/5347.035875 29/46/20700 EXT EXT-37 28/5344.03487 29/46/20700 EXT EXT-34 28/5344.03487 29/46/20700 EXT EXT-36 28/5344.03487 29/46/20700 | 6477-30 287-3346-5666 6477-31 287-3346-3537 6477-32 287-3346-3328 6477-34 287-3345-3857 647-35 287-3345-3357 647-36 287-3345-3357 | EX77.37 28°53'45.5490' EX77.38 28°53'45.5156' | March Marc | 1977 1977-46 1975-1912-1915 2006/2012-1915-1915-1915-1915-1915-1915-1915-19 | 607.53 28°53°45.0146°5 607.54 28°53°42.8947°5 607.56 28°53°42.7081°5 6077.57 28°53°42.6554°5 | EXT-55 28°33412587°5 EXT-65 28°53414947°5 EXT-65 28°53414947°5 EXT-65 28°5341,701°5 EXT-65 28°5342,701°5 EXT-65 28°5342,071°5 | 1.000(200.02) (3.000(19)5.02) | | | ore Dwg: reg 2.2 plan er top158.cwg A3 |
| | | | S | | | | | | | | | | | | | | | Ref: wgs84)cadfiles\ogn\rhino\on-shore \sept 2018 or top158\plan compilation |
| | | | | | | | | | | | | | | | | 2 | ediaender. Burger and Volkmann Land Surveyors | PO Box 154, Stelenbasch, 7599, +27.21 8864004 +427.21 8878039 e-mell Into@fovsurvey.co.zs |

| 7 | | | | | | | | |
|-------------------|---------------------------------------|------|------|---|-----------------|--------|------------|--------------------------|
| KWAZULU-NATAL | FS | 2 | 0 | N0FS000000000000200000 | KWAZULU-NATAL | FS | 800 | 18 |
| KWAZULU-NATAL | FS | 4 | 0 | N0FS00000000000400000 | KWAZULU-NATAL | FS | 800 | 23 |
| KWAZULU-NATAL | FS | 798 | 0 | N0FS00000000079800000 | KWAZULU-NATAL | FS | 800 | 24 |
| KWAZULU-NATAL | FS | 798 | 1 | N0FS000000000079800001 | KWAZULU-NATAL | FS | 800 | 26 |
| KWAZULU-NATAL | FS | 798 | 5 | N0FS00000000079800005 | KWAZULU-NATAL | FS | 800 | 27 |
| KWAZULU-NATAL | FS | 798 | 9 | N0FS000000000079800006 | KWAZULU-NATAL | FS | 800 | 28 N0FS000000000800000 |
| KWAZULU-NATAL | FS | 798 | 52 | N0FS000000000079800052 | KWAZULU-NATAL | FS | 800 | 29 |
| KWAZULU-NATAL | FS | 798 | 81 | N0FS000000000079800081 | KWAZULU-NATAL | FS | 800 | 30 NOFS0000000008C |
| KWAZULU-NATAL | FS | 798 | 06 | NOFS000000000079800090 | KWAZULU-NATAL | FS | 800 | 33 NOFS000000000080003 |
| KWAZULU-NATAL | FS | 798 | 93 | NOFS000000000079800093 | KWAZULU-NATAL | FS | 800 | |
| KWAZULU-NATAL | FS | 798 | 104 | N0FS000000000079800104 | KWAZULU-NATAL | FS | 800 | 35 NOFS000000000830 |
| KWAZULU-NATAL | FS | 798 | 114 | N0FS000000000079800114 | KWAZULU-NATAL | FS | 800 | |
| KWAZULU-NATAL | FS | 798 | 115 | N0FS00000000079800115 | KWAZULU-NATAL | FS | 800 | 37 N0FS000000000800000 |
| KWAZULU-NATAL | FS | 798 | 140 | N0FS00000000079800140 | KWAZULU-NATAL | FS | 800 | 39 NOFS000000000800003 |
| KWAZULU-NATAL | FS | 798 | 158 | N0FS00000000079800158 | KWAZULU-NATAL | FS | 800 | 40 |
| KWAZULU-NATAL | SE | 798 | 162 | NOFS0000000000162 | KWAZULU-NATAL | FS | 800 | 41 |
| KWAZUUL-NATAI | 23 | 798 | 163 | NOFS0000000000163 | KWAZUIU-NATAI | FS | 800 | 42 |
| CW/AZULU-NATAL | 2 2 | 798 | 1691 | NOFSOODOOOO000000000000000000000000000000 | KWAZIIII-NATAI | S. B. | 800 | 42 |
| MAYAZIHII MATAL | 2 2 | 208 | 120 | 02100000000000000000000000000000000000 | MANAZOEO MATAI | 2 2 | 100 | P C |
| NW AZOLO-IVA I AL | 2 2 | 967 | 177 | 110F3000000000013001 | WAZOLO-19AIAL | 2 | 90T | _ |
| VAZULU-INATAL | 2 8 | 190 | 1/1 | NOFSUCUCUCUUU/980UI/I | NWAZULU-INATAL | 3 | 801 | - |
| NWAZULU-INATAL | 2 5 | 790 | 1/2 | NOF SUCCOODER 172 | NWAZULU-INATAL | 52 | 801 | 7 |
| KWAZULU-INATAL | 2 5 | 86/ | 1/3 | NOF-SUCUDUOUUU/98001/3 | KWAZULU-INATAL | 2 : | 801 | 4 1 |
| WAZULU-INALAL | 2 | 86/ | 6/1 | NUFSUCUCUCUO / 9800 I / 9 | KWAZULU-NAIAL | 2 | TOS | n • |
| KWAZULU-NATAL | 2 | 86/ | 180 | NOFSUCCOORDINATED | KWAZULU-NAIAL | 2 | 108 108 | ۱ و |
| KWAZULU-NATAL | 2 | 86/ | 187 | NOF5000000000/9800182 | KWAZULU-NAIAL | FS | 108 | _ |
| KWAZULU-NATAL | FS | 798 | 189 | NOFS000000000079800189 | KWAZULU-NATAL | FS | 801 | 00 1 |
| KWAZULU-NATAL | FS. | 798 | 194 | NOFS00000000079800194 | KWAZULU-NAIAL | FS | 801 | 6 |
| KWAZULU-NATAL | 2 | 798 | 195 | NOFS000000000079800195 | KWAZULU-NAIAL | FS | 801 | 10 |
| KWAZULU-NATAL | FS | 798 | 197 | N0FS00000000079800197 | KWAZULU-NATAL | FS | 801 | 11 |
| KWAZULU-NATAL | FS | 798 | 204 | N0FS00000000079800204 | KWAZULU-NATAL | FS | 801 | 12 |
| KWAZULU-NATAL | FS | 798 | 205 | N0FS00000000079800205 | KWAZULU-NATAL | FS | 801 | 13 |
| KWAZULU-NATAL | -S | 798 | 206 | N0FS000000000079800206 | KWAZULU-NATAL | FS | 801 | 14 |
| KWAZULU-NATAL | FS | 798 | 207 | N0FS000000000079800207 | KWAZULU-NATAL | FS | 801 | 15 NOFS0000000008010001 |
| KWAZULU-NATAL | FS | 798 | 208 | N0FS00000000079800208 | KWAZULU-NATAL | FS | 801 | 16 |
| KWAZULU-NATAL | FS | 798 | 209 | N0FS000000000079800209 | KWAZULU-NATAL | FS | 801 | 17 N0FS0000000008010001 |
| KWAZULU-NATAL | FS | 798 | 210 | N0FS000000000079800210 | KWAZULU-NATAL | FS | 801 | 19 N0FS00000000080100015 |
| KWAZULU-NATAL | FS | 798 | 211 | N0FS000000000079800211 | KWAZULU-NATAL | FS | 801 | 20 NOFS0000000008010002 |
| KWAZULU-NATAL | FS | 798 | 212 | N0FS000000000079800212 | KWAZULU-NATAL | FS | 801 | 21 N0FS0000000008010002 |
| KWAZULU-NATAL | FS | 798 | 213 | N0FS00000000079800213 | KWAZULU-NATAL | FS | 801 | |
| KWAZULU-NATAL | FS | 798 | 214 | N0FS00000000079800214 | KWAZULU-NATAL | FS | 801 | 23 N0FS000000008010002 |
| KWAZULU-NATAL | FS | 798 | 215 | N0FS00000000079800215 | KWAZULU-NATAL | FS | 872 | 0 |
| KWAZULU-NATAL | ES | 798 | 216 | NOFS000000000079800216 | KWAZULU-NATAL | FS | 872 | 1 NOFS000000008720000 |
| KWAZULU-NATAL | FS | 798 | 218 | N0FS000000000079800218 | KWAZULU-NATAL | ES | 872 | 2 |
| KWAZUIII-NATAI | FS | 798 | 219 | NOFS000000000000000000000000000000000000 | KWAZIIII-NATAI | FS | 877 | 4 |
| KWAZULU-NATAL | FS | 798 | 220 | NOFS000000000000000000000000000000000000 | KWAZUI II-NATAI | FS | 877 | |
| WAZIIII NATAL | 2 2 | 700 | 227 | NOESO00000000000000000000000000000000000 | MAZILLI NATAL | 5 | 07.0 | 0 4 |
| KWAZULU-NATAI | 5 2 | 867 | 227 | NOESOOOOOOOOOOOOOOOOOOOOOOOOOOOOOOOOOOO | KWAZIIII-NATAI | FC | 877 | 7 |
| KWAZULU NATAL | 2 2 | 867 | 222 | NOFSOODOOOO000000000000000000000000000000 | KWAZIIII-NATAI | 2.5 | 877 | - ox |
| VWAZIII II NATAL | 2 2 | 208 | 727 | NOE5000000000000000000000000000000000000 | MANAZILLI NATAL | 2 | 7/0 | 0 |
| WWAZULU-INATAL | 2 2 | 002/ | 225 | NOESO00000000000000000000000000000000000 | WWAZULU-WATAL | 52 | 7/0 | 01 |
| AZOLO-INATAL | 2 23 | 0027 | 200 | NOESO00000000000000000000000000000000000 | WWAZULU-WATAL | 5. 2.3 | 070 | 101 |
| KWAZULU-INATAL | 2 5 | 798 | 277 | NOF SUCCOOCCOOCCO | KWAZULU-INATAL | 5. | 8/2 | II |
| KWAZULU-INATAL | 2 23 | 06/ | 900 | NOESOOOOOOOOO338 | KWAZULU-NATAL | 13 | 1005 | 5 - |
| AZULU-IMATAL | 2 5 | 96/ | 077 | NOT 200000000001388 | NWAZOLO-IVALAL | 57 | COOT | - |
| KWAZULU-NATAL | | 200 | | | | | | |
| | ֓֓֓֓֜֜֜֜֓֓֓֓֓֓֓֓֓֓֓֓֓֓֓֓֓֓֓֓֓֓֓֓֓֓֓֓֓ | 967 | 677 | NUFSUCUCUCUUT/9800229 | KWAZULU-NATAL | 5 | 1005 | Z NUFSUCUCUCUTUCSUUCIS |

12/3/346

KwaZulu-Natal

| PROVINCE | REGISTRATION DISTRICT FARM NUMBER PORTION NUMBER | EARM NUMBER | PORTION NIIMBER | IPICODE | PROVINCE | REGISTRATION DISTRICT | FARM NU |
|-----------------|--|-------------|-----------------|--|-----------------|-----------------------|---------|
| Ā | FS | 798 | 231 | NOFS00000000079800231 | KWAZULU-NATAL | FS | |
| KWAZULU-NATAL | FS | 798 | 232 | N0FS000000000079800232 | KWAZULU-NATAL | FS | |
| KWAZULU-NATAL | FS | 798 | 233 | N0FS00000000079800233 | KWAZULU-NATAL | FS | |
| KWAZULU-NATAL | FS | 798 | 234 | N0FS00000000079800234 | KWAZULU-NATAL | FS | |
| KWAZULU-NATAL | FS | 798 | 235 | N0FS000000000079800235 | KWAZULU-NATAL | FS | |
| KWAZULU-NATAL | FS | 798 | 236 | N0FS00000000079800236 | KWAZULU-NATAL | FS | |
| KWAZULU-NATAL | FS | 798 | 237 | N0FS00000000079800237 | KWAZULU-NATAL | FS | |
| KWAZULU-NATAL | FS | 798 | 238 | N0FS00000000079800238 | KWAZULU-NATAL | FS | |
| KWAZULU-NATAL | FS | 798 | 239 | NOFS00000000079800239 | KWAZULU-NATAL | FS | |
| KWAZULU-NATAL | 2 2 | 798 | 240 | NOF SOUDOUGOU / 9800 Z40 | KWAZULU-NATAL | 2 | |
| MWAZULU-INATAL | 2 2 | 700 | 147 | NOF SOUGOOOD OF A SOUGHT | MWAZULU-INATAL | 5 2 | |
| KWAZULU-INATAL | 2 5 | 798 | 242 | NOFSOCIONOCOCOSSAS | NWAZOLU-NATAL | 3 | |
| KWAZULU-NATAL | 2 8 | 798 | 243 | NUFSUUUUUUUUU / 9800 Z43 | KWAZULU-NATAL | 2 : | |
| KWAZULU-NAIAL | <u>د</u> ا | 86/ | 744 | NOFSUGGOODOU/9800244 | KWAZULU-NATAL | 3 13 | |
| KWAZULU-NATAL | 2 2 | 798 | 245 | NOF SOCIOOCOCO / 9800 245 | KWAZULU-NATAL | 2 | |
| KWAZULU-NATAL | 2 2 | 798 | 747 | NOF SCOOL OF SCOOL | KWAZULU-IMATAL | 51 | |
| KWAZUIU-NATAI | FS | 798 | 248 | NOFS00000000079800248 | KWAZUIU-NATAI | S | |
| KWAZUI II-NATAI | FS | 798 | 249 | NOFS000000000079800249 | KWAZUI II-NATAI | FS | |
| KWAZULU-NATAL | FS | 798 | 250 | N0FS00000000079800250 | KWAZULU-NATAL | FS | |
| KWAZULU-NATAL | FS | 798 | 251 | N0FS000000000079800251 | KWAZULU-NATAL | FS | |
| KWAZULU-NATAL | FS | 862 | 252 | N0FS00000000079800252 | KWAZULU-NATAL | FS | |
| KWAZULU-NATAL | FS | 800 | 1 | N0FS000000000080000001 | KWAZULU-NATAL | FS | |
| KWAZULU-NATAL | FS | 800 | 5 | N0FS000000000080000005 | KWAZULU-NATAL | FS | |
| KWAZULU-NATAL | FS | 800 | 9 | N0FS000000000080000006 | KWAZULU-NATAL | FS | |
| KWAZULU-NATAL | FS | 800 | 7 | N0FS00000000080000007 | KWAZULU-NATAL | FS | |
| KWAZULU-NATAL | FS | 800 | 6 | N0FS0000000000800000009 | KWAZULU-NATAL | FS | |
| KWAZULU-NATAL | FS | 800 | 11 | N0FS000000000080000011 | KWAZULU-NATAL | FS | |
| KWAZULU-NATAL | FS | 800 | 15 | N0FS000000000080000015 | KWAZULU-NATAL | FS | |
| KWAZULU-NATAL | FS | 800 | 16 | N0FS000000000080000016 | KWAZULU-NATAL | FS | |
| KWAZULU-NATAL | FS | 1389 | 77 | N0FS00000000138900077 | KWAZULU-NATAL | FS | |
| KWAZULU-NATAL | FS | 1389 | 78 | N0FS00000000138900078 | KWAZULU-NATAL | FS | |
| KWAZULU-NATAL | FS | 1389 | 80 | N0FS00000000138900080 | KWAZULU-NATAL | FS | |
| KWAZULU-NATAL | FS | 1389 | 87 | N0FS00000000138900087 | KWAZULU-NATAL | FS | |
| KWAZULU-NATAL | FS | 1389 | 93 | NOFS00000000138900093 | KWAZULU-NATAL | FS | |
| KWAZULU-NAIAL | 2 5 | 1389 | 94 | NOF-SUGGOOD 138900094 | KWAZULU-NATAL | ۲ | |
| KWAZULU-NAIAL | 2 5 | 1389 | 96 | NOFSUCUCUCULISSSOUGS | KWAZULU-NATAL | ۲ | |
| KWAZULU-NATAL | 3 5 | 1389 | 100 | NOFS0000000138900100 | KWAZULU-NATAL | \$ 5 | |
| KWAZULU-NATAL | 2 5 | 1389 | 103 | NOFSOUDDOUGH 38900 IUS | KWAZULU-NATAL | 2 : | |
| KWAZULU-NATAL | 2 4 | 1380 | 111 | NOFSOCOCOCO 138900103 | KWAZULU-IMATAL | 55 | |
| KWAZULU-NATAL | FS | 1389 | 112 | N0FS00000000138900112 | KWAZULU-NATAL | FS | |
| KWAZULU-NATAL | FS | 1389 | 113 | NOFS00000000138900113 | KWAZULU-NATAL | FS | |
| KWAZULU-NATAL | FS | 1389 | 114 | N0FS00000000138900114 | KWAZULU-NATAL | FS | |
| KWAZULU-NATAL | FS | 1389 | 115 | N0FS00000000138900115 | KWAZULU-NATAL | FS | |
| KWAZULU-NATAL | FS | 1389 | 117 | N0FS00000000138900117 | KWAZULU-NATAL | FS | |
| KWAZULU-NATAL | FS | 1389 | 118 | N0FS00000000138900118 | KWAZULU-NATAL | FS | |
| KWAZULU-NATAL | FS | 1389 | 119 | N0FS00000000138900119 | KWAZULU-NATAL | FS | |
| KWAZULU-NATAL | FS | 1389 | 120 | N0FS00000000138900120 | KWAZULU-NATAL | FS | |
| KWAZULU-NATAL | FS | 1389 | 121 | N0FS0000000138900121 | KWAZULU-NATAL | FS | |
| KWAZULU-NATAL | FS | 1389 | 122 | N0FS00000000138900122 | KWAZULU-NATAL | FS | |
| KWAZULU-NATAL | FS | 1389 | 123 | N0FS0000000138900123 | KWAZULU-NATAL | FS | |
| KWAZULU-NATAL | FS | 1389 | 126 | N0FS00000000138900126 | KWAZULU-NATAL | FS | |
| KWAZULU-NATAL | S. I | 1389 | 127 | - 1 | KWAZULU-NATAL | FS | |
| KWAZULU-NATAL | FS | 1389 | 129 | N0FS00000000138900129 | KWAZULU-NATAL | FS | |

 α

| PROVINCE | REGISTRATION DISTRICT | FARM NUMBER | PORTION NUMBER | LPI CODE |
|---------------|-----------------------|-------------|----------------|-------------------------|
| KWAZULU-NATAL | FS | 2168 | 13 | N0FS000000000216800013 |
| KWAZULU-NATAL | FS | 2168 | 14 | N0FS00000000016800014 |
| KWAZULU-NATAL | FS | 2168 | 18 | |
| KWAZULU-NATAL | FS | 2168 | 20 | N0FS000000000216800020 |
| KWAZULU-NATAL | FS | 2168 | 21 | N0FS00000000016800021 |
| KWAZULU-NATAL | Sd | 3068 | 3 | NOFS00000000390600003 |
| KWAZULU-NATAL | FS | 3906 | 4 | N0FS00000000390600004 |
| KWAZULU-NATAL | FS | 3906 | 9 | |
| KWAZULU-NATAL | FS | 3975 | 0 | |
| KWAZULU-NATAL | FS | 3981 | 0 | NOFS00000000398100000 |
| KWAZULU-NATAL | FS | 4120 | 0 | N0FS000000000412000000 |
| KWAZULU-NATAL | FS | 4131 | 3 | N0FS000000000413100003 |
| KWAZULU-NATAL | FS | 4131 | 4 | N0FS00000000413100004 |
| KWAZULU-NATAL | FS | 4210 | 0 | N0FS00000000421000000 |
| KWAZULU-NATAL | FS | 4210 | 1 | N0FS0000000004210000001 |
| KWAZULU-NATAL | FS | 4210 | 2 | N0FS0000000004210000002 |
| KWAZULU-NATAL | FS | 4210 | 3 | N0FS00000000421000003 |
| KWAZULU-NATAL | FS | 4210 | 4 | N0FS00000000421000004 |
| KWAZULU-NATAL | FS | 4327 | 0 | N0FS000000000432700000 |
| KWAZULU-NATAL | FS | 4327 | 1 | N0FS000000000432700001 |
| KWAZULU-NATAL | FS. | 4327 | 2 | N0FS000000000432700002 |
| KWAZULU-NATAL | FS | 4327 | 3 | N0FS000000000432700003 |
| KWAZULU-NATAL | FS | 4327 | 4 | |
| KWAZULU-NATAL | FS | 4327 | 5 | 11.1 |
| KWAZULU-NATAL | FS | 4327 | 6 | N0FS000000000432700006 |
| KWAZULU-NATAL | FS | 4327 | 7 | N0FS000000000432700007 |
| KWAZULU-NATAL | FS | 4327 | 8 | N0FS000000000432700008 |
| KWAZULU-NATAL | FS. | 4327 | 6 | N0FS000000000432700009 |
| KWAZULU-NATAL | FS | 4327 | 10 | |
| KWAZULU-NATAL | FS | 4327 | 11 | N0FS000000000432700011 |
| KWAZULU-NATAL | FS | 4327 | 12 | NOFS000000000432700012 |
| KWAZULU-NATAL | FS | 4327 | 15 | N0FS000000000432700015 |
| KWAZULU-NATAL | FS | 4327 | 16 | - 3 |
| KWAZULU-NATAL | FS | 4327 | 17 | N0FS00000000432700017 |
| KWAZULU-NATAL | FS | 4327 | 18 | |
| KWAZULU-NATAL | FS | 4328 | 0 | N0FS000000000432800000 |
| KWAZULU-NATAL | FS | 4328 | 2 | |
| KWAZULU-NATAL | FS | 4328 | 3 | 11 |
| KWAZULU-NATAL | FS | 4328 | 4 | |
| KWAZULU-NATAL | FS | 4328 | 5 | _ |
| KWAZULU-NATAL | FS | 4328 | 9 | - 4 |
| KWAZULU-NATAL | FS | 4328 | 8 | |
| KWAZULU-NATAL | FS | 4328 | 6 | |
| KWAZULU-NATAL | FS | 4328 | 10 | _ |
| KWAZULU-NATAL | FS | 4328 | 11 | - 1 |
| KWAZULU-NATAL | FS | 4328 | 14 | |
| KWAZULU-NATAL | FS | 4328 | 15 | N0FS00000000432800015 |
| KWAZULU-NATAL | FS | 4329 | T | N0FS000000000432900001 |
| KWAZULU-NATAL | FS | 4329 | 2 | N0FS00000000432900002 |
| KWAZULU-NATAL | FS | 4344 | 1 | _ |
| KWAZULU-NATAL | FS | 4344 | 9 | |
| KWAZULU-NATAL | FS | 4344 | 88 | _ |
| KWAZULU-NATAL | FS | 4451 | 0 | - 1 |
| KWAZULU-NATAL | FS | 4451 | 1 | |
| KWAZULU-NATAL | FS | 4501 | 0 | NOFS000000000450100000 |

| LPI CODE | NOFS00000000191600036 | N0FS00000000191600037 | N0FS00000000191600038 | N0FS00000000191600039 | N0FS00000000192700000 | N0FS0000000016800022 | N0FS00000000217700257 | | 000217700263 | N0FS00000000217700269 | N0FS00000000217700270 | N0FS00000000217700272 | N0FS00000000217700274 | N0FS00000000217700275 | N0FS00000000217700276 | N0FS00000000217700277 | N0FS00000000217700278 | N0FS00000000217700279 | N0FS00000000217700280 | N0FS00000000217700281 | N0FS0000000017700282 | N0FS00000000217700283 | N0FS00000000217700284 | N0FS00000000295400000 | N0FS00000000295400001 | N0FS00000000295400002 | N0FS00000000295400004 | N0FS00000000295400005 | N0FS00000000295400006 | N0FS00000000295400007 | N0FS00000000295400008 | N0FS00000000295400009 | N0FS00000000295400010 | N0FS00000000295800000 | N0FS00000000295800001 | NOFS0000000297600000 | N0FS00000000297600001 | N0FS00000000297600002 | N0FS00000000297600003 | N0FS00000000297600004 | NOFSOUDOUDOUZB/600005 | N0FS00000000297600006 | N0FS00000000297600007 | N0FS00000000297600034 | N0FS00000000297600035 | N0FS00000000297600036 | N0FS00000000297600037 | N0FS00000000298100000 | N0FS00000000298100001 | N0FS00000000298100002 | N0FS00000000298100003 | N0FS00000000298100004 | N0FS00000000298100005 | N0FS00000000298200001 | N0FS00000000298200002 |
|--|-----------------------|-----------------------|-----------------------|-----------------------|-----------------------|----------------------|-----------------------|---------------|---------------|-----------------------|-----------------------|-----------------------|-----------------------|-----------------------|-----------------------|-----------------------|-----------------------|-----------------------|-----------------------|-----------------------|----------------------|-----------------------|-----------------------|-----------------------|-----------------------|-----------------------|-----------------------|-----------------------|-----------------------|-----------------------|-----------------------|-----------------------|-----------------------|-----------------------|-----------------------|----------------------|-----------------------|-----------------------|-----------------------|-----------------------|-----------------------|-----------------------|-----------------------|-----------------------|-----------------------|-----------------------|-----------------------|-----------------------|-----------------------|-----------------------|-----------------------|-----------------------|-----------------------|-----------------------|-----------------------|
| | | -7. | | _ | _ | | | | | | | | | | | | | | | | | | | | | _ | | | 3 3 | _ | | | | | | | | _ | | | | | | | | | | | | | | | | | N0FS00000 |
| PORTION NUMBER | 36 | 37 | 38 | 39 | 0 | 22 | 257 | 262 | 263 | 269 | 270 | 272 | 274 | 275 | 276 | 77.7 | 278 | 279 | 280 | 281 | 282 | 283 | 284 | 0 | 1 | 2 | 4 | 5 | 9 | 7 | 8 | 6 | 10 | 0 | 1 | 0 | 1 | 2 | 3 | 4 | 2 | 9 | 7 | 34 | 35 | 36 | 37 | 0 | 1 | 2 | 3 | 4 | 5 | 1 | 2 |
| FARM NUMBER | 1916 | 1916 | 1916 | 1916 | 1927 | 2168 | 2177 | 2177 | 2177 | 2177 | 2177 | 2177 | 2177 | 2177 | 2177 | 2177 | 2177 | 2177 | 2177 | 2177 | 2177 | 2177 | 2177 | 2954 | 2954 | 2954 | 2954 | 2954 | 2954 | 2954 | 2954 | 2954 | 2954 | 2958 | 2958 | 2976 | 2976 | 2976 | 2976 | 2976 | 9/67 | 2976 | 2976 | 2976 | 2976 | 2976 | 2976 | 2981 | 2981 | 2981 | 2981 | 2981 | 2981 | 2982 | 2982 |
| REGISTRATION DISTRICT FARM NUMBER PORTION NUMBER | FS | FS | FS | FS | FS | FS | FS | FS | FS | FS | FS | FS | FS | FS | FS | FS | FS | FS | FS | FS | FS | FS | FS | FS | FS | FS | FS | FS | FS | FS | FS | FS | FS | FS | FS | FS | FS | FS | FS | FS | FS | FS | FS | FS | FS | FS | FS | FS | FS | FS | FS | FS | FS | FS | FS |
| PROVINCE | - | KWAZULU-NATAL | KWAZULU-NATAL | KWAZULU-NATAL | KWAZULU-NATAL | KWAZULU-NATAL | KWAZULU-NATAL | KWAZULU-NATAL | KWAZULU-NATAL | KWAZULU-NATAL | KWAZULU-NATAL | KWAZULU-NATAL | KWAZULU-NATAL | KWAZULU-NATAL | KWAZULU-NATAL | KWAZULU-NATAL | KWAZULU-NATAL | KWAZULU-NATAL | KWAZULU-NATAL | KWAZULU-NATAL | KWAZULU-NATAL | KWAZULU-NATAL | KWAZULU-NATAL | KWAZULU-NATAL | KWAZULU-NATAL | KWAZULU-NATAL | KWAZULU-NATAL | KWAZULU-NATAL | KWAZULU-NATAL | KWAZULU-NATAL | KWAZULU-NATAL | KWAZULU-NATAL | KWAZULU-NATAL | KWAZULU-NATAL | KWAZULU-NATAL | KWAZULU-NATAL | KWAZULU-NATAL | KWAZULU-NATAL | KWAZULU-NATAL | KWAZULU-NATAL | KWAZULU-NAIAL | KWAZULU-NATAL |

| PLCODE | PROVINCE | REGISTRATION DISTRICT | FARM NUMBER PO | PORTION NUMBER | DE |
|----------------|---------------|-----------------------|----------------|--------------------------|------------|
| 0000298200003 | KWAZULU-NATAL | FS | 838 | NOFS000 | 0483800000 |
| 0000298200004 | KWAZULU-NATAL | FS | 4838 | 1 N0FS000000048380000 | 0483800001 |
| 0000298200005 | KWAZULU-NATAL | FS | 4907 | 1 N0FS000000049070000 | 0490700001 |
| 0000298600001 | KWAZULU-NATAL | FS | 4915 | 0 N0FS0000000491500000 | 0491500000 |
| 0000298600002 | KWAZULU-NATAL | Sd | 4915 | 1 NOFS0000000049150000 | 0491500001 |
| 0000298600003 | KWAZULU-NATAL | Sł | 4915 | 2 N0FS0000000049150000 | 0491500002 |
| 0000298600004 | KWAZULU-NATAL | FS | 4924 | 0 NOFS0000000492400000 | 0492400000 |
| 0000298600006 | KWAZULU-NATAL | FS | 4924 | 1 NOFS0000000049240000 | 0492400001 |
| 0000298600009 | KWAZULU-NATAL | FS | 4924 | 2 N0FS0000000049240000 | 0492400002 |
| 0000298600010 | KWAZULU-NATAL | FS | 4924 | _ | 0492400003 |
| 0000298600011 | KWAZULU-NATAL | FS | 4926 | 0 NOFS0000000049260000C | 0492600000 |
| 0000300700000 | KWAZULU-NATAL | FS | 4926 | 1 NOFS00000000492.60000: | 0492600001 |
| 0000300700001 | KWAZULU-NATAL | FS | 4978 | 0 NOFS0000000049780000 | 0497800000 |
| 0000300700002 | KWAZULU-NATAL | FS | 4978 | 3 NOFS000000049780000 | 0497800003 |
| 0000301500001 | KWAZULU-NATAL | FS | 4978 | 5 NOFS000000049780000 | 3497800005 |
| 0000301500002 | KWAZULU-NATAL | FS | 4978 | 6 N0FS0000000497800006 | 0497800006 |
| 0000317200001 | KWAZULU-NATAL | FS | 4978 | 7 N0FS000000049780000 | 0497800007 |
| 0000318000001 | KWAZULU-NATAL | FS | 4978 | 11 N0FS000000049780001 | 0497800011 |
| 0000318000002 | KWAZULU-NATAL | FS | 4978 | 16 N0FS000000049780001 | 0497800016 |
| 00000329000000 | KWAZULU-NATAL | FS | 4978 | 18 NOFS0000000497800018 | 0497800018 |
| 0000329100003 | KWAZULU-NATAL | Sd | 4979 | 1 N0FS0000000049790000 | 1497900001 |
| 0000329100004 | KWAZULU-NATAL | FS | 4979 | 2 NOFS0000000049790000 | 0497900002 |
| 0000329100005 | KWAZULU-NATAL | SH | 4979 | 3 N0FS0000000049790000 | 0497900003 |
| 0000329100007 | KWAZULU-NATAL | SH | 4979 | 4 NOFS000000049790000 | 7497900004 |
| 0000329100011 | KWAZULU-NATAL | FS | 4979 | 5 N0FS0000000049790000 | 3497900005 |
| 00000329100016 | KWAZULU-NATAL | Sł | 2030 | 1 NOFS0000000050300000 | 0503000001 |
| 0000329100017 | KWAZULU-NATAL | FS | 5030 | 2 N0FS000000005030000 | 0503000002 |
| 0000329100019 | KWAZULU-NATAL | Sd | 2030 | 3 N0FS0000000050300000 | 0503000003 |
| 0000329100020 | KWAZULU-NATAL | SH | 2030 | 6 NOFS0000000050300000 | 0503000006 |
| 0000329100024 | KWAZULU-NATAL | SH | 2030 | 8 NOFS0000000050300000 | 0503000008 |
| 0000347000000 | KWAZULU-NATAL | FS | 2030 | 9 NOFS0000000050300000 | 0203000000 |
| 0000351500000 | KWAZULU-NATAL | FS | 5078 | 0 NOFS0000000050780000 | 0507800000 |
| 0000351500001 | KWAZULU-NATAL | FS | 5078 | 1 NOFS0000000050780000 | 0507800001 |
| 0000367100000 | KWAZULU-NATAL | FS | 5078 | 2 N0FS0000000050780000 | 0507800002 |
| 0000390600001 | KWAZULU-NATAL | FS | 5078 | | 0507800003 |
| 0000982400004 | KWAZULU-NATAL | FS | 9825 | 0 N0FS00000000982500000 | 0000052860 |
| 0000217700256 | KWAZULU-NATAL | FS | 9825 | 1 N0FS0000000098250000 | 0982500001 |
| 0000507800004 | KWAZULU-NATAL | FS | 9959 | 0 N0FS00000000995900000 | 0000065660 |
| 000060090000 | KWAZULU-NATAL | FS | 9959 | 2 N0FS0000000099590000 | 3995900002 |
| 8000060090000 | KWAZULU-NATAL | FS | 9959 | 3 NOFS0000000099590000 | 0995900003 |
| 0000000000000 | KWAZULU-NATAL | FS | 9959 | | 2995900007 |
| 0000600900011 | KWAZULU-NATAL | FS | 6366 | - | 995900009 |
| 000008909000 | KWAZULU-NATAL | FS | 9959 | | 0995900010 |
| 0000065500000 | KWAZULU-NATAL | FS | 9959 | | 0995900013 |
| 0000060890000 | KWAZULU-NATAL | FS | 6366 | 15 NOFS0000000099590001 | 0995900015 |
| 0000680900001 | KWAZULU-NATAL | FS | 9959 | | 0995900016 |
| 0000680900003 | KWAZULU-NATAL | FS | 9959 | 18 NOFS00000000995900018 | 1995900018 |
| 000070700001 | KWAZULU-NATAL | FS | 9959 | - 1 | 0995900019 |
| 00000727100000 | KWAZULU-NATAL | FS | 9959 | - 1 | 0995900020 |
| 0000727100001 | KWAZULU-NATAL | FS | 6366 | | 0995900022 |
| 00000728300000 | KWAZULU-NATAL | FS | 9959 | | 0995900023 |
| 0000000920000 | KWAZULU-NATAL | FS | 9959 | _ | 0995900024 |
| 00000760000002 | KWAZULU-NATAL | FS | 9959 | | 0995900025 |
| 0000076000003 | KWAZULU-NATAL | FS | 9959 | 28 N0FS00000000995900028 | 0995900028 |
| 0000076000004 | KWAZULU-NATAL | FS | 6366 | 29 NOFS00000000995900029 | 1995900029 |

| LPI CODE | N0FS00000000298200003 | N0FS00000000298200004 | N0FS00000000298200005 | N0FS00000000298600001 | N0FS00000000298600002 | N0FS00000000298600003 | N0FS00000000298600004 | NOFS00000000298600006 | N0FS000000000298600009 | N0FS000000000298600010 | NOFS00000000298600011 | N0FS00000000300700000 | NOFS000000000300700001 | N0FS00000000300700002 | N0FS00000000301500001 | N0FS00000000301500002 | N0FS00000000317200001 | N0FS00000000318000001 | N0FS000000003180000002 | NOFS00000000329000000 | N0FS00000000329100003 | NOFS00000000329100004 | NOFS00000000329100005 | NOFS00000000329100007 | NOFS00000000329100011 | N0FS00000000329100016 | N0FS00000000329100017 | N0FS00000000329100019 | NOFS00000000329100020 | N0FS00000000329100024 | N0FS00000000347000000 | N0FS00000000351500000 | N0FS00000000351500001 | N0FS00000000367100000 | N0FS00000000390600001 | N0FS00000000982400004 | N0FS00000000217700256 | N0FS00000000507800004 | NOFS000000000600900007 | NOFS000000000000000000000000000000000000 | NOF-S000000000000000000000000000000000000 | NOFS0000000000000011 | N0FS00000000606800000 | N0FS00000000665500000 | N0FS00000000680900000 | N0FS00000000680900001 | N0FS00000000680900003 | N0FS0000000007070000001 | N0FS00000000727100000 | N0FS00000000727100001 | N0FS00000000728300000 | N0FS00000000760000000 | N0FS000000000760000002 | N0FS00000000760000003 |
|-----------------------------------|-----------------------|-----------------------|-----------------------|-----------------------|-----------------------|-----------------------|-----------------------|-----------------------|------------------------|------------------------|-----------------------|-----------------------|------------------------|-----------------------|-----------------------|-----------------------|-----------------------|-----------------------|------------------------|-----------------------|-----------------------|-----------------------|-----------------------|-----------------------|-----------------------|-----------------------|-----------------------|-----------------------|-----------------------|-----------------------|-----------------------|-----------------------|-----------------------|-----------------------|-----------------------|-----------------------|-----------------------|-----------------------|------------------------|--|---|----------------------|-----------------------|-----------------------|-----------------------|-----------------------|-----------------------|-------------------------|-----------------------|-----------------------|-----------------------|-----------------------|------------------------|-----------------------|
| PORTION NUMBER | m | 4 | 2 | 1 | 2 | 8 | 4 | 9 | 6 | 10 | 11 | 0 | 1 | 2 | 1 | 2 | 1 | 1 | 2 | 0 | 3 | 4 | 5 | 7 | 11 | 16 | 17 | 19 | 20 | 24 | 0 | 0 | 1 | 0 | 1 | 4 | 256 | 4 | 7 | ∞ | 10 | 11 | 0 | 0 | 0 | T | 3 | 1 | 0 | 1 | 0 | 0 | 2 | 8 |
| T FARM NUMBER | 2982 | 2982 | 2982 | 2986 | 2986 | 2986 | 2986 | 2986 | 2986 | 2986 | 2986 | 3007 | 3007 | 3007 | 3015 | 3015 | 3172 | 3180 | 3180 | 3290 | 3291 | 3291 | 3291 | 3291 | 3291 | 3291 | 3291 | 3291 | 3291 | 3291 | 3470 | 3515 | 3515 | 3671 | 3906 | 9824 | 2177 | 5078 | 6009 | 6009 | 6009 | 6009 | 8909 | 6655 | 6089 | 6089 | 6089 | 7070 | 7271 | 7271 | 7283 | 2000 | 2009 | 7600 |
| REGISTRATION DISTRICT FARM NUMBER | FS | FS | FS | FS | FS | FS | FS | S: | FS | FS | FS | FS | FS | FS | FS | FS | FS | FS | FS | FS | FS | FS | S. | FS | FS | FS | S. | FS | FS | FS | FS | FS | FS | FS | FS | FS | FS | FS | FS |
| PROVINCE | IAL | KWAZULU-NATAL | KWAZULU-NATAL | KWAZULU-NATAL | KWAZULU-NATAL | KWAZULU-NATAL | KWAZULU-NATAL | KWAZULU-NATAL | KWAZULU-NATAL | KWAZULU-NATAL | KWAZULU-NATAL | KWAZULU-NATAL | KWAZULU-NATAL | KWAZULU-NATAL | KWAZULU-NATAL | KWAZULU-NATAL | KWAZULU-NATAL | KWAZULU-NATAL | KWAZULU-NATAL | KWAZULU-NATAL | KWAZULU-NATAL | KWAZULU-NATAL | KWAZULU-NATAL | KWAZULU-NATAL | KWAZULU-NATAL | KWAZULU-NATAL | KWAZULU-NATAL | KWAZULU-NATAL | KWAZULU-NATAL | KWAZULU-NATAL | KWAZULU-NATAL | KWAZULU-NATAL | KWAZULU-NATAL | KWAZULU-NATAL | KWAZULU-NATAL | KWAZULU-NATAL | KWAZULU-NATAL | KWAZULU-NATAL | KWAZULU-NATAL | KWAZULU-NATAL | KWAZULU-NATAL | KWAZULU-NATAL | KWAZULU-NATAL | KWAZULU-NATAL | KWAZULU-NATAL | KWAZULU-NATAL | KWAZULU-NATAL |

| PROVINCE | REGISTRATION DISTRICT | FARM NUMBER PORTION NUMBER | MBER LPI CODE |
|-----------------|-----------------------|----------------------------|---------------------------|
| KWAZULU-NATAL | FS | 959 | 30 N0FS00000000995900030 |
| KWAZULU-NATAL | S:4 | 6366 | 33 N0FS00000000995900033 |
| KWAZULU-NATAL | FS | 9959 | 41 N0FS00000000995900041 |
| KWAZULU-NATAL | FS | 10535 | 0 N0FS00000001053500000 |
| KWAZULU-NATAL | FS | 10546 | 0 N0FS00000001054600000 |
| KWAZULU-NATAL | FS | 10546 | |
| KWAZULU-NATAL | FS | 10981 | _ |
| KWAZULU-NATAL | FS S | 10981 | 1 NOFS0000001098100001 |
| KWAZULU-NATAL | FS | 10981 | |
| KWAZULU-NATAL | FS | 10981 | - 1 |
| KWAZULU-NATAL | FS | 10981 | _ |
| KWAZULU-NATAL | FS | 10981 | 3 NOFSOCOOCO1098100005 |
| KWAZULU-NATAL | £ 1: | 10981 | |
| KWAZULU-NATAL | F5 | 10001 | 10 NOFSOCOOCCION 11 |
| WWAZULU-INATAL | 53 | 10981 | 12 NOFSCOODOOGLOSGIOGET |
| KWAZOLU-IWATAL | F3 FC | 11175 | |
| KWAZULU-NATAI | FS | 11175 | |
| KWAZULU-NATAL | 54 | 11176 | |
| KWAZULU-NATAI | F. F. | 11176 | |
| KWAZULU-NATAL | FS | 11176 | 1 |
| KWAZULU-NATAL | FS | 11176 | |
| KWAZULU-NATAL | FS | 11431 | |
| KWAZULU-NATAL | 5.5 | 11530 | |
| KWAZULU-NATAL | FS | 12407 | 0 N0FS0000001240700000 |
| KWAZULU-NATAL | FS | 12407 | |
| KWAZULU-NATAL | FS | 12474 | |
| KWAZULU-NATAL | FS | 12474 | |
| KWAZULU-NATAL | FS | 13102 | 0 N0FS00000001310200000 |
| KWAZULU-NATAL | FS | 13102 | 1 N0FS00000001310200001 |
| KWAZULU-NATAL | FS | 13102 | 2 N0FS00000001310200002 |
| KWAZULU-NATAL | FS | 13102 | 3 NOFS00000001310200003 |
| KWAZULU-NATAL | FS | 13102 | 4 N0FS00000001310200004 |
| KWAZULU-NATAL | FS | 13102 | 25 |
| KWAZULU-NATAL | FS | 13102 | 6 N0FS00000001310200006 |
| KWAZULU-NATAL | FS | 13102 | 7 N0FS00000001310200007 |
| KWAZULU-NATAL | FS | 13102 | - 4 |
| KWAZULU-NATAL | FS | 13102 | 25 |
| KWAZULU-NATAL | SE 12 | 13102 | |
| KWAZULU-NATAL | 55 | 13102 | 12 NOFSOCOOCC1210200013 |
| MWAZULU-INATAL | 53 | 15102 | - |
| VWAZULU-INATAL | 53 | 13102 | 14 NIDESOCODOCULATOROGUES |
| VWAZULU-INATAL | 33 | 13102 | - 6 |
| KWAZULU-INATAI | F3 F6 | 13102 | |
| KWAZULU-NATAI | F2 F6 | 13160 | |
| KWAZULU-NATAI | 51 | 13169 | |
| KWAZULU-NATAI | 51 | 13169 | - 6 |
| KWAZOLO-IVATAL | 1.3 | 12160 | |
| KWAZOLO-INATAL | 51 | 14133 | 33 |
| MAZOLO-IMATAL | 51 | 14202 | |
| KWAZULU-NATAL | 55 | 14202 | 0 NOFSOCOCOOT142020000 |
| KWAZIIII-NATAI | F. F. | 14313 | |
| KWAZIJI I-NATAI | 54 | 14897 | |
| KWAZULU-NATAI | 51 23 | 14897 | Z NOESOCOCOCI 489700007 |
| NVVACOLUZIONI I | 2 | LICOLT | L ANNO ACCUTACIONOCIONI I |

| LPI CODE | N0FS00000000760000006 | NOFS000000000760000007 | NOF SUCUDUCULA / BUUUUUS | 00000070500000 | NOF SUGGOOD OUT 95300000 | NUFSUGUOUUUU8US4UUUUU | NOFS00000000803400001 | NOFS00000000808400000 | NOFS00000000808400001 | N0FS00000000808500000 | N0FS00000000808500001 | N0FS00000000810200000 | N0FS00000000812400000 | N0FS00000000812400001 | N0FS00000000812400003 | N0FS00000000815500000 | N0FS00000000818600000 | N0FS00000000818700000 | N0FS00000000818800000 | NUFSUGGOOGGOOGGOOGGOOGGOOGGOOGGOOGGOOGGOOGG | NUFSUCUCUCUU825300001 | 0000003420000 | NOFSOCOOOOOS34200003 | NOFS00000000011300000 | NOESOOOOOOOO847300002 | N0FS00000000853200001 | N0FS00000000853300000 | N0FS00000000858800000 | N0FS00000000882700000 | NOFS00000000898700000 | NOFSUCUODODOSO3200001. | NOFS000000000004100000 | N0FS000000000004100001 | N0FS00000000008600000 | N0FS00000000927800000 | N0FS00000000940200000 | NOF SOUGOOOGO 940 ZOOOO | NOF SOUDOUGOUGHANDOUGH | NOF SOUCCOORDINGS | NOFSOCOOOOOSSO400001 | NOFS00000000960400003 | NOES000000000960400004 | N0FS00000000960400005 | N0FS000000000960400006 | N0FS000000000960400014 | N0FS000000000960400015 | N0FS00000000960400017 | N0FS00000000960400018 | N0FS00000000960400023 | N0FS000000000960400024 |
|-----------------------|-----------------------|------------------------|--------------------------|----------------|--------------------------|-----------------------|-----------------------|-----------------------|-----------------------|-----------------------|-----------------------|-----------------------|-----------------------|-----------------------|-----------------------|-----------------------|-----------------------|-----------------------|-----------------------|---|-----------------------|----------------|----------------------|-----------------------|-----------------------|-----------------------|-----------------------|-----------------------|-----------------------|-----------------------|------------------------|------------------------|------------------------|-----------------------|-----------------------|-----------------------|-------------------------|------------------------|-------------------|----------------------|-----------------------|------------------------|-----------------------|------------------------|------------------------|------------------------|-----------------------|-----------------------|-----------------------|--------------------------|
| SER | | - /- | 8 NOFSOC | | _ | o NOFSOC | | O NOFSOC | L | L | 1 N0FS00 | | | | | 0 NOFSOC | _ | | 0 NOFSOC | 3 | I NOFSOC | | 3 NOFSOC | L | | | | | | | | 0 NOFSOC | | | | Ц | I NOFSOC | 1 | 1 NOFSOC | ┸ | 3 NOFSOC | L | 5 NOFSOC | | | 15 NOFSOC | 17 NOFSOC | | | 24 N0FS00000000960400024 |
| PORTION NUMBER | | | | | | | | | | | | | | | | | | | | | | | | | | | | | | | | | | | | | | | | | | | | | | | | | | |
| DISTRICT FARM NUMBER | 2000 | 7600 | 7900 | 1007 | /953 | 8054 | 8083 | 8084 | 8084 | 8085 | 8085 | 8102 | 8124 | 8124 | 8124 | 8155 | 8186 | 8187 | 8188 | 8253 | 8253 | 0347 | 8342 | 8473 | 8473 | 8532 | 8533 | 8588 | 8827 | 8987 | 9032 | 9041 | 9041 | 9806 | 9278 | 9402 | 9402 | 9402 | 9333 | 9604 | 9604 | 9604 | 9604 | 9604 | 9604 | 9604 | 9604 | 9604 | 9604 | 9604 |
| REGISTRATION DISTRICT | FS | FS | 55 | 7.2 | 2 5 | 2 5 | 2 52 | FS | 3 2 | 2 5 | S | S 33 | FS | 5 5 | FS | FS | FS | FS | FS | 2 5 | 2 2 | 2 2 | 2 % | FS | FS | FS | FS | FS | FS | FS | FS | FS | FS |
| PROVINCE | KWAZULU-NATAL | KWAZULU-NATAL | KWAZULU-NATAL | MWAZULU-INATAL | KWAZULU-NATAL | KWAZULU-NAIAL | KWAZULU-NATAL | KWAZULU-NATAL | MWAZULU-INATAL | KWAZULU-NATAL | KWAZIJI II-NATAI | KWAZUIU-NATAI | KWAZULU-NATAL | KWAZULU-NATAL | KWAZULU-NATAL | KWAZULU-NATAL | KWAZULU-NATAL | KWAZULU-NATAL | KWAZULU-NATAL | KWAZULU-NATAL | KWAZULU-NATAL | KWAZULU-NATAL | KWAZULU-NATAL | KWAZULU-NATAL | KWAZULU-NATAL | MWAZULU-NATAL | KWAZULU-NATAL | KWAZULU-NATAL | KWAZUI U-NATAI | KWAZULU-NATAL | KWAZULU-NATAL | KWAZULU-NATAL | KWAZULU-NATAL | KWAZULU-NATAL | KWAZULU-NATAL | KWAZULU-NATAL | KWAZULU-NATAL |

12/3/346

KwaZulu-Natal

| | NOFS00 | NOFS00 | NOFS00 | NOFS00 | NOFSOO | NOFS00 | NOFS00 | | NOFS00 | NOFS00 | | NOFSOO | NOFS00 | NOFS00 | NOFS00 | NOFS00 | NOFSOO | NOFS00 | NOFS00 | NOFS00 | NOFS00 | NOFS00 | NOFS00 | NOFS00 | NOFS00 | | _ | NOFS00 | NOFS00 | | NOFS00 | | | | | | NOFS00 | | _ | _ | - 3 | NOFS00 | NOFS00 | NOFS00 | NOFS00 | NOFSOO | NOFSOO | NOFS00 | NOFS00 | NOFS00 | NOFS00 | NOFSOO | NOFS00 | | NOFSOO |
|------------------------------|---------------|---------------|---------------|--------------------------|--------------------------|--------------------------|-------------------------|------------------------|-------------------------|-------------------------|--------------------------|-------------------------|-------------------------|--------------------------|-------------------------|-------------------------|-------------------------|-------------------------|------------------------|-------------------------|-------------------------|------------------------|------------------------|------------------------|------------------------|------------------------|------------------------|------------------------|------------------------|------------------------|------------------------|------------------------|-------------------------|------------------------|------------------------|------------------------|------------------------|-------------------------|-------------------------|-------------------------|------------------------|------------------------|------------------------|-------------------------|-------------------------|-------------------------|------------------------|-------------------------|-------------------------|------------------------|-------------------------|-------------------------|-------------------------|-------------------------|-------------------------|
| PORTION NUMBER | τ | 2 | 3 | 4 | 5 | 9 | 6 | 10 | 11 | 12 | 137 | 138 | 139 | 140 | 141 | 142 | 143 | 144 | 145 | 146 | 141 | 148 | 149 | 121 | 152 | 153 | 154 | 155 | 156 | 157 | 158 | 159 | 160 | 161 | 162 | 163 | 164 | 165 | 166 | 167 | 168 | 191 | 196 | 197 | 198 | 503 | 207 | 208 | 209 | 210 | 0 | 1 | 2 | 0 | 0 |
| FARM NUMBER | 14899 | 14899 | 14899 | 14899 | 14899 | 14899 | 14899 | 14899 | 14899 | 14899 | 15988 | 15988 | 15988 | 15988 | 15988 | 15988 | 15988 | 15988 | 15988 | 15988 | 15988 | 15988 | 15988 | 15988 | 15988 | 15988 | 15988 | 15988 | 15988 | 15988 | 15988 | 15988 | 15988 | 15988 | 15988 | 15988 | 15988 | 15988 | 15988 | 15988 | 15988 | 15988 | 15988 | 15988 | 15988 | 15988 | 15988 | 15988 | 15988 | 15988 | 16034 | 16034 | 16034 | 16079 | 16407 |
| REGISTRATION DISTRICT | FS | FS | FS | FS | FS | FS | FS | FS | FS | FS | FS | FS | FS | FS | FS | FS | FS | FS | FS | FS | FS | Sd | Sd | Sd | FS | FS | FS | FS | FS | FS | FS | FS | FS | FS | FS | FS | FS | FS | FS | FS | FS | FS | FS | FS | FS | FS | FS |
| PROVINCE | KWAZULU-NATAL | KWAZULU-NATAL | KWAZULU-NATAL | KWAZULU-NATAL | KWAZULU-NATAL | KWAZULU-NATAL | KWAZULU-NATAL | KWAZULU-NATAL | KWAZULU-NATAL | KWAZULU-NATAL | KWAZULU-NATAL | KWAZULU-NATAL | KWAZULU-NATAL | KWAZULU-NATAL | KWAZULU-NATAL | KWAZULU-NATAL | KWAZULU-NATAL | KWAZULU-NATAL | KWAZULU-NATAL | KWAZULU-NATAL | KWAZULU-NATAL | KWAZULU-NATAL | KWAZULU-NATAL | KWAZULU-NATAL | KWAZULU-NATAL | KWAZULU-NATAL | KWAZULU-NATAL | KWAZULU-NATAL | KWAZULU-NATAL | KWAZULU-NATAL | KWAZULU-NATAL | KWAZULU-NATAL | KWAZULU-NATAL | KWAZULU-NATAL | KWAZULU-NATAL | KWAZULU-NATAL | KWAZULU-NATAL | KWAZULU-NATAL | KWAZULU-NATAL | KWAZULU-NATAL | KWAZULU-NATAL | KWAZULU-NATAL | KWAZULU-NATAL | KWAZULU-NATAL | KWAZULU-NATAL | KWAZULU-NATAL | KWAZULU-NATAL | KWAZULU-NATAL | KWAZULU-NATAL | KWAZULU-NATAL | KWAZULU-NATAL | KWAZULU-NATAL | KWAZULU-NATAL | KWAZULU-NATAL | KWAZULU-NATAL |
| N NUMBER LPI CODE | | | _ | 39 N0FS00000000960400039 | 44 N0FS00000000960400044 | 45 N0FS00000000960400045 | 0 N0FS00000000960500000 | 0 N0FS0000000982400000 | 1 N0FS00000000982400001 | 3 N0FS00000000982400003 | 14 NOFS00000001489900014 | 15 N0FS0000001489900015 | 16 N0FS0000001489900016 | 17 N0FS00000001489900017 | 22 N0FS0000001489900022 | 23 N0FS0000001489900023 | 24 N0FS0000001489900024 | 25 N0FS0000001489900025 | 0 N0FS0000001495500000 | 0 N0FS00000001495600000 | 2 N0FS00000001495600002 | 3 N0FS0000001495600003 | 0 N0FS0000001506300000 | 0 N0FS0000001514200000 | 1 N0FS0000001514200001 | 2 N0FS0000001514200002 | 3 N0FS0000001514200003 | 4 N0FS0000001514200004 | 5 N0FS0000001514200005 | 6 N0FS0000001514200006 | 7 N0FS0000001514200007 | 0 N0FS0000001519800000 | 1 N0FS00000001519800001 | 4 N0FS0000001519800004 | 0 N0FS0000001532900000 | 3 N0FS0000001535800003 | 4 N0FS0000001535800004 | 0 N0FS00000001536500000 | 1 N0FS00000001536500001 | 2 N0FS00000001536500002 | 3 N0FS0000001536500003 | 4 N0FS0000001536500004 | 5 N0FS0000001536500005 | 6 N0FS00000001536500006 | 7 N0FS00000001536500007 | 0 N0FS00000001553900000 | 1 N0FS0000001556300001 | 0 N0FS00000001557400000 | 1 N0FS00000001557400001 | 0 N0FS0000001558800000 | 0 N0FS00000001560200000 | 1 N0FS00000001560200001 | 2 N0FS00000001560200002 | 3 N0FS00000001560200003 | 6 N0FS00000001560200006 |
| FARM NUMBER PORTION NUMBER | 9604 | 9604 | 9604 | 9604 | 9604 | 9604 | 3605 | 9824 | 9824 | 9824 | 14899 | 14899 | 14899 | 14899 | 14899 | 14899 | 14899 | 14899 | 14955 | 14956 | 14956 | 14956 | 15063 | 15142 | 15142 | 15142 | 15142 | 15142 | 15142 | 15142 | 15142 | 15198 | 15198 | 15198 | 15329 | 15358 | 15358 | 15365 | 15365 | 15365 | 15365 | 15365 | 15365 | 15365 | 15365 | 15539 | 15563 | 15574 | 15574 | 15588 | 15602 | 15602 | 15602 | 15602 | 15602 |
| REGISTRATION DISTRICT FARM N | FS | FS | FS | FS | FS | FS | FS | S : | FS | FS | FS | FS | FS | FS | FS | FS | FS | FS | FS | FS | FS | FS | FS | FS | FS | FS | FS | FS | FS | FS | FS | FS | FS | FS | FS | FS | FS | FS | FS | FS | FS | FS | FS | FS | FS | FS | FS | FS | FS | FS | FS | FS | FS | FS | FS |
| PROVINCE | KWAZULU-NATAL | KWAZULU-NATAL | KWAZULU-NATAL | KWAZULU-NATAL | KWAZULU-NATAL | KWAZULU-NATAL | KWAZULU-NATAL | KWAZULU-NATAL | KWAZULU-NATAL | KWAZULU-NATAL | KWAZULU-NATAL | KWAZULU-NATAL | KWAZULU-NATAL | KWAZULU-NATAL | KWAZULU-NATAL | KWAZULU-NATAL | KWAZULU-NATAL | KWAZULU-NATAL | KWAZULU-NATAL | KWAZULU-NATAL | KWAZULU-NATAL | KWAZULU-NATAL | KWAZULU-NATAL | KWAZULU-NATAL | KWAZULU-NATAL | KWAZULU-NATAL | KWAZULU-NATAL | KWAZULU-NATAL | KWAZULU-NATAL | KWAZULU-NATAL | KWAZULU-NATAL | KWAZULU-NATAL | KWAZULU-NATAL | KWAZULU-NATAL | KWAZULU-NATAL | KWAZULU-NATAL | KWAZULU-NATAL | KWAZULU-NATAL | KWAZULU-NATAL | KWAZULU-NATAL | KWAZULU-NATAL | KWAZULU-NATAL | KWAZULU-NATAL | KWAZULU-NATAL | KWAZULU-NATAL | KWAZULU-NATAL | KWAZULU-NATAL | KWAZULU-NATAL | KWAZULU-NATAL | KWAZULU-NATAL | KWAZULU-NATAL | KWAZULU-NATAL | KWAZULU-NATAL | KWAZULU-NATAL | KWAZULU-NATAL |

_

| | ment of the fact that a second of the fact | ŀ | and the state of t | 1 |
|----------------|--|-------|--|---|
| KWAZIIII-NATAI | REGISTRATION DISTRICT | 16408 | TON TON MOINDEN | NOFSOODOOT 640800000 |
| KWAZUIII-NATAI | 2 2 | 16408 | 1 | NOFS000001640800001 |
| KWAZULU-NATAL | FS | 16467 | 0 | NOFS0000001646700000 |
| KWAZULU-NATAL | FS | 16775 | 0 | NOFS00000001677500000 |
| KWAZULU-NATAL | FS | 16841 | 0 | NOFS00000001684100000 |
| KWAZULU-NATAL | FS | 16845 | 0 | N0FS00000001684500000 |
| KWAZULU-NATAL | FS | 16866 | 0 | NOFS00000001686600000 |
| KWAZULU-NATAL | FS | 16867 | 0 | N0FS00000001686700000 |
| KWAZULU-NATAL | FS | 16867 | T | N0FS0000001686700001 |
| KWAZULU-NATAL | FS. | 16917 | 0 | NOFS00000001691700000 |
| KWAZULU-NATAL | 158 | 16989 | 0 | NOFS00000001698900000 |
| KWAZULU-NATAL | FS | 16989 | 1 | NOFS00000001698900001 |
| KWAZULU-NATAL | FS | 17230 | 0 | N0FS00000001723000000 |
| KWAZULU-NATAL | FS | 17231 | 0 | N0FS00000001723100000 |
| KWAZULU-NATAL | FS | 17250 | 0 | N0FS00000001725000000 |
| KWAZULU-NATAL | FS | 17291 | 0 | N0FS00000001729100000 |
| KWAZULU-NATAL | FS | 17291 | 2 | N0FS00000001729100002 |
| KWAZULU-NATAL | FS | 17292 | 0 | N0FS00000001729200000 |
| KWAZULU-NATAL | FS | 17292 | 1 | N0FS00000001729200001 |
| KWAZULU-NATAL | FS | 17292 | 3 | N0FS00000001729200003 |
| KWAZULU-NATAL | FS | 17293 | 0 | N0FS00000001729300000 |
| KWAZULU-NATAL | FS | 17386 | 0 | N0FS00000001738600000 |
| KWAZULU-NATAL | FS | 17386 | 1 | N0FS00000001738600001 |
| KWAZULU-NATAL | FS | 17386 | 2 | N0FS00000001738600002 |
| KWAZULU-NATAL | FS | 17399 | 0 | N0FS00000001739900000 |
| KWAZULU-NATAL | FS | 17399 | 1 | N0FS00000001739900001 |
| KWAZULU-NATAL | FS | 17530 | 0 | N0FS00000001753000000 |
| KWAZULU-NATAL | FS | 17530 | 1 | N0FS00000001753000001 |
| KWAZULU-NATAL | FS | 17530 | 2 | N0FS00000001753000002 |
| KWAZULU-NATAL | FS | 17530 | 3 | N0FS00000001753000003 |
| KWAZULU-NATAL | FS | 17530 | 4 | NOFS00000001753000004 |
| KWAZULU-NATAL | FS | 17533 | 0 | NOFS00000001753300000 |
| KWAZULU-NATAL | FS | 17544 | 0 | N0FS00000001754400000 |
| KWAZULU-NATAL | FS | 17579 | 0 | N0FS00000001757900000 |
| KWAZULU-NATAL | FS | 17591 | 0 | N0FS00000001759100000 |
| KWAZULU-NATAL | FS | 17591 | 9 | NOFS00000001759100006 |
| KWAZULU-NATAL | FS | 17698 | 1 | NOFS00000001769800001 |
| KWAZULU-NATAL | FS | 17750 | 0 | NOFS00000001775000000 |
| KWAZULU-NATAL | FS | 17772 | 0 | NOFS00000001777200000 |
| KWAZULU-NATAL | FS | 17829 | 0 | NOFS00000001782900000 |
| KWAZULU-NATAL | FS | 17934 | 0 | NOFS00000001793400000 |
| KWAZULU-NATAL | GR | 8529 | 1 | N0GR00000000852900001 |
| KWAZULU-NATAL | GR | 8905 | 0 | NOG R00000000890500000 |
| KWAZULU-NATAL | GR | 9708 | 0 | NOGR00000000970800000 |
| KWAZULU-NATAL | GR | 9708 | 1 | N0GR00000000970800001 |
| KWAZULU-NATAL | GR | 10635 | 0 | N0GR0000001063500000 |
| KWAZULU-NATAL | GR | 10635 | 1 | N0GR0000001063500001 |
| KWAZULU-NATAL | GR | 10635 | 2 | N0GR0000001063500002 |
| KWAZULU-NATAL | GR | 11390 | 0 | N0GR0000001139000000 |
| KWAZULU-NATAL | GR | 11390 | 1 | N0GR0000001139000001 |
| KWAZULU-NATAL | GR | 11390 | 2 | NOGR00000001139000002 |
| KWAZULU-NATAL | GR | 16639 | 0 | N0GR0000001663900000 |
| KWAZULU-NATAL | GR | 18019 | 0 | N0GR0000001801900000 |
| KWAZULU-NATAL | GS | 356 | 0 | N0GS000000000035600000 |
| KWAZULU-NAIAL | ŝ | /6/ | 5 | I NOCESCOCOCOCOCO STON IO |

| | | ٦ | | | 21 | | ٦ | Ţ | | ٦ | _ | | <u></u> | _ | | 10 | ر. ا | 7 | I | _ | _ | | | _ | | | .0 | | _ | | \Box | _1 | ٦ | | | | ر. | | <u>, </u> | J., | 1, | Ţ. | Ţ | J., | Ţ | | Tue | I | Τ. | Ţ | I. | T. | 10 | L. |
|--|-----------------------|-----------------------|-----------------------|-----------------------|-----------------------|-----------------------|-----------------------|-----------------------|-----------------------|-----------------------|-----------------------|-----------------------|-----------------------|-----------------------|-----------------------|-----------------------|-----------------------|-----------------------|-----------------------|-----------------------|-----------------------|-----------------------|-----------------------|-----------------------|-----------------------|-----------------------|-----------------------|----------------------|-----------------------|-----------------------|-----------------------|-----------------------|-----------------------|-----------------------|-----------------------|-----------------------|-----------------------|-----------------------|--|----------------------|-------------------------|---|---|----------------------|-----------------------|-----------------------|---------------|--|---------------------|---|------------------------|------------------------|------------------------|-----------------------|
| LPI CODE | NOFS00000001567300000 | N0FS00000001573500000 | N0FS00000001578500000 | NOFS00000001598800000 | N0FS00000001598800002 | NOFS00000001598800003 | NOFS00000001598800016 | NOFS00000001598800017 | NOFS00000001598800018 | NOFS00000001598800019 | NOFS00000001598800020 | N0FS00000001598800021 | NOFS00000001598800022 | NOFS00000001598800023 | N0FS00000001598800024 | NOFS00000001598800025 | NOFS00000001598800026 | NOFS00000001598800027 | N0FS00000001598800028 | N0FS00000001598800029 | N0FS00000001598800030 | N0FS00000001598800031 | N0FS00000001598800032 | NOFS00000001598800033 | N0FS00000001598800034 | N0FS00000001598800035 | N0FS00000001598800036 | N0FS0000000159880003 | NOFS00000001598800038 | NOFS00000001598800039 | NOFS00000001598800040 | NOFS00000001598800041 | NOFS00000001598800042 | N0FS00000001598800043 | N0FS00000001598800044 | N0FS00000001598800045 | N0FS00000001598800046 | NOFS00000001598800047 | NOF500000001598800048 | NOFSOCOOOCITSS000049 | NOFSOCIODOCO 1598800135 | NOGSOOOOOOOOOSSOOOOOOOOOOOOOOOOOOOOOOOO | NOESOOOOOOOOOOOOOOOOOOOOOOOOOOOOOOOOOOO | NGSS0000000009720003 | NOGS00000000009720009 | N0GS00000000009720005 | | DUUUUS SUUR SUUR SUUR SUUR SUUR SUUR SUU | NOGS000000000075000 | 200003500000000000000000000000000000000 | NOGS000000000097600003 | NOGS000000000097600004 | N0GS000000000097600005 | NOGS00000000097600006 |
| | NOFSOC | NOFSOC | NOFSOC | N0FS00 | NOFSOC | N0FS00 | NOFSOC | NOFS00 | NOFSOC | NOESOL | NOFSOC | NOGSOL | NOGSO | NOGSON | NOGSON | NOGSOC | NOGSOC | NOGSOC | NOGSO | NOGSO | NOGSO | NOGSO(| NOGSO(| NOGSO |
| PORTION NUMBER | 0 | 0 | 0 | 0 | 2 | 3 | 16 | 17 | 18 | 19 | 20 | 21 | 22 | 23 | 24 | 25 | 26 | 27 | 28 | 29 | 30 | 31 | 32 | 33 | 34 | 35 | 36 | 37 | 38 | 39 | 40 | 41 | 42 | 43 | 44 | 45 | 46 | 47 | 48 | 135 | 136 | 1 | , | 2 | A | 1 | 9 | C | | 2 | ı m | 4 | 2 | 9 |
| FARM NUMBER | 15673 | 15735 | 15785 | 15988 | 15988 | 15988 | 15988 | 15988 | 15988 | 15988 | 15988 | 15988 | 15988 | 15988 | 15988 | 15988 | 15988 | 15988 | 15988 | 15988 | 15988 | 15988 | 15988 | 15988 | 15988 | 15988 | 15988 | 15988 | 15988 | 15988 | 15988 | 15988 | 15988 | 15988 | 15988 | 15988 | 15988 | 15988 | 15988 | 15088 | 15988 | 625 | 62.6 | 977 | 977 | 972 | 972 | 976 | 976 | 976 | 926 | 926 | 926 | 926 |
| REGISTRATION DISTRICT FARM NUMBER PORTION NUMBER | FS | FS | FS | FS | FS | FS | FS | FS | FS. | FS | FS | FS | 2 5 | 2 2 | 2 2 | 35 | 35 | S S | 35 | 65 | 68 | 55 | 39 | 35 | 65 | S9 | 95 | GS |
| PROVINCE | KWAZULU-NATAL | KWAZULU-NATAL | KWAZULU-NATAL | KWAZULU-NATAL | KWAZULU-NATAL | KWAZULU-NATAL | KWAZULU-NATAL | KWAZULU-NATAL | KWAZULU-NATAL | KWAZULU-NATAL | KWAZULU-NATAL | KWAZULU-NATAL | KWAZULU-NATAL | MWAZULU-IMATAL | KWAZIIII-NATAI | KWAZIIII-NATAI | KWAZIIII-NATAI | KWAZIIII-NATAI | KWAZIJI I-NATAI | KWAZULU-NATAL | KWAZULU-NATAL | KWAZIIII-NATAI | KWAZULU-NATAL | KWAZULU-NATAL | KWAZULU-NATAL | KWAZULU-NATAL | KWAZULU-NATAL | KWAZULU-NATAL |

 ∞

| | | ŀ | | |
|----------------|-----------------------|---------------|----------------|--------------------------|
| PROVINCE | REGISTRATION DISTRICT | FAKM NUMBEK P | PORTION NUMBER | LPI CODE |
| KWAZULU-NATAL | 50 | 767 | 3 | |
| KWAZUIII-NATAI | 59 | 767 | 9 | |
| KWAZULU-NATAL | SS | 797 | . 10 | |
| KWAZULU-NATAL | GS | 767 | 9 | |
| KWAZULU-NATAL | 65 | 767 | 7 | N0GS000000000079700007 |
| KWAZULU-NATAL | GS | 262 | 6 | |
| KWAZULU-NATAL | GS | 797 | 10 | _ |
| KWAZULU-NATAL | GS | 797 | 11 | |
| KWAZULU-NATAL | GS | 797 | 12 | |
| KWAZULU-NATAL | gs | 797 | 13 | _ |
| KWAZULU-NATAL | GS | 797 | 18 | |
| KWAZULU-NATAL | GS | 797 | 19 | |
| KWAZULU-NATAL | GS | 797 | 20 | |
| KWAZULU-NATAL | GS | 797 | 25 | |
| KWAZULU-NATAL | GS | 797 | 40 | |
| KWAZULU-NATAL | gs | 797 | 41 | |
| KWAZULU-NATAL | GS | 799 | 0 | |
| KWAZULU-NATAL | 65 | 662 | 1 | _ |
| KWAZULU-NATAL | 65 | 662 | 2 | |
| KWAZULU-NATAL | 65 | 662 | 5 | |
| KWAZULU-NATAL | 65 | 662 | 9 | |
| KWAZULU-NATAL | GS | 662 | 7 | |
| KWAZULU-NATAL | 68 | 799 | 8 | |
| KWAZULU-NATAL | 95 | 799 | 10 | N0GS000000000079900010 |
| KWAZULU-NATAL | 89 | 662 | 13 | N0GS000000000013 |
| KWAZULU-NATAL | 95 | 008 | 0 | |
| KWAZULU-NATAL | 65 | 008 | 9 | 600000080000000000S50N |
| KWAZULU-NATAL | GS | 008 | 10 | |
| KWAZULU-NATAL | 68 | 008 | 15 | |
| KWAZULU-NATAL | GS | 800 | 25 | N0GS000000000000000025 |
| KWAZULU-NATAL | GS | 800 | 31 | NOGS000000000080000031. |
| KWAZULU-NATAL | GS | 800 | 32 | |
| KWAZULU-NATAL | GS | 800 | 38 | |
| KWAZULU-NATAL | GS | 800 | 44 | N0GS0000000000800000044 |
| KWAZULU-NATAL | GS | 819 | 1 | |
| KWAZULU-NATAL | GS | 819 | 4 | |
| KWAZULU-NATAL | GS | 819 | 5 | |
| KWAZULU-NATAL | GS | 819 | 9 | |
| KWAZULU-NATAL | GS | 819 | 7 | |
| KWAZULU-NATAL | GS | 819 | 6 | |
| KWAZULU-NATAL | GS | 819 | 11 | N0GS00000000081900011 |
| KWAZULU-NATAL | 65 | 819 | 12 | N0GS00000000081900012 |
| KWAZULU-NATAL | 65 | 819 | 13 | N0GS00000000081900013 |
| KWAZULU-NATAL | 65 | 819 | 14 | |
| KWAZULU-NATAL | 65 | 819 | 16 | |
| KWAZULU-NATAL | 65 | 819 | 18 | |
| KWAZULU-NATAL | GS | 819 | 19 | |
| KWAZULU-NATAL | 65 | 819 | 22 | |
| KWAZULU-NATAL | 65 | 819 | 24 | - |
| KWAZULU-NATAL | 65 | 819 | 27 | |
| KWAZULU-NATAL | GS | 819 | 28 | _ |
| KWAZULU-NATAL | GS | 819 | 30 | - 5 |
| KWAZULU-NATAL | \$5 83 | 819 | 31 | NOGS000000000081900031 |
| KWAZULU-NATAL | co | CTO | 7c | I ZCOUUCLEUNDUUUUUS INUI |

| | | _ | _ | | _ | | | _ | _ | _ | | _ | _ | _ | | | | _ | | _ | | _ | _ | _ | | _ | | _ | _ | _ | _ | _ | _ | _ | _ | | | _ | _ | _ | | | _ | _ | _ | _ | | _ | _ | _ | _ | _ | _ |
|-----------------------------------|------------------------|-----------------------|-----------------------|-----------------------|-----------------------|-----------------------|-----------------------|------------------------|------------------------|------------------------|-----------------------|-----------------------|-----------------------|-----------------------|------------------------|-----------------------|-----------------------|-----------------------|-----------------------|-----------------------|-----------------------|------------------------|-----------------------|-----------------------|-----------------------|-----------------------|-----------------------|-----------------------|-----------------------|-----------------------|-----------------------|-----------------------|-----------------------|-----------------------|-----------------------|------------------------|------------------------|-----------------------|-----------------------|-----------------------|-----------------------|-----------------------|-----------------------|-----------------------|----------------------|----------------------|-----------------------|-----------------------|-----------------------|----------------------|-----------------------|-----------------------|-----------------------|
| LPICODE | N0GS000000000007600007 | N0GS00000000100200000 | N0GS00000000100200001 | N0GS00000000100200003 | N0GS00000000100200004 | N0GS00000000100400000 | N0GS00000000100400001 | N0GS000000000100400002 | N0GS000000000100400003 | N0GS000000001004000004 | N0GS00000000100400005 | N0GS00000000100400006 | N0GS00000000100400007 | N0GS00000000100400008 | N0GS000000001004000009 | N0GS00000000100400010 | N0GS00000000100400013 | N0GS00000000100400014 | N0GS00000000100400015 | N0GS00000000100400016 | N0GS00000000100400017 | N0GS000000000100400018 | N0GS00000000100400019 | N0GS00000000100400021 | N0GS00000000100900012 | N0GS00000000101300001 | N0GS00000000101300003 | N0GS00000000101300004 | N0GS00000000101300005 | N0GS00000000101300006 | NOGS00000000101300007 | NOGS00000000101300008 | NOGS00000000101300010 | N0GS00000000101300011 | N0GS00000000101300012 | N0GS000000000101300013 | N0GS000000000101300014 | N0GS00000000101300015 | N0GS00000000101300016 | N0GS00000000101300017 | N0GS00000000101300018 | N0GS00000000101300021 | N0GS00000000101300022 | N0GS00000000102300000 | NOGS0000000102300002 | NGSS0000000102300003 | N0GS00000000102300004 | N0GS00000000102300005 | N0GS00000000102300006 | N0GS0000000102300007 | N0GS00000000102300012 | N0GS00000000102300014 | N0GS00000000102300015 |
| PORTION NUMBER | 7 | 0 | 1 | 8 | 4 | 0 | 1 | 2 | 3 | 4 | 5 | 9 | 7 | 8 | 6 | 10 | 13 | 14 | 15 | 16 | 17 | 18 | 19 | 21 | 12 | 1 | m · | 4 | 2 | 9 | \ 0 | 0 | 10 | 11 | 12 | 13 | 14 | 15 | 16 | 17 | 18 | 21 | 22 | 0 | 2 | 70 | 4 | 2 | 9 | 7 | 12 | 14 | 15 |
| | | 1002 | 1002 | 1002 | 1002 | 1004 | 1004 | 1004 | 1004 | 1004 | 1004 | 1004 | 1004 | 1004 | 1004 | 1004 | 1004 | 1004 | 1004 | 1004 | 1004 | 1004 | 1004 | 1004 | 1009 | 1013 | 1013 | 1013 | 1013 | 1013 | 1013 | 1013 | 1013 | 1013 | 1013 | 1013 | 1013 | 1013 | 1013 | 1013 | 1013 | 1013 | 1013 | 1023 | 1023 | 1023 | 1023 | 1023 | 1023 | 1023 | 1023 | 1023 | 1023 |
| REGISTRATION DISTRICT FARM NUMBER | GS | GS GS | 65 | 99 | 95 | 95 | GS | GS | GS | GS | GS | GS | GS | GS | GS | GS | GS | GS | GS | GS | GS | GS | GS | GS | GS | GS | GS | GS | GS | GS | 3 | 55 | GS GS | GS | GS | GS | GS | GS | GS | gs | GS. | es | GS | GS | 65 | 65 | GS | GS | GS. | GS | 65 | GS | GS |
| PROVINCE | KWAZULU-NATAL | KWAZULU-NATAL | KWAZULU-NATAL | KWAZULU-NATAL | KWAZULU-NATAL | KWAZULU-NATAL | KWAZULU-NATAL | KWAZULU-NATAL | KWAZULU-NATAL | KWAZULU-NATAL | KWAZULU-NATAL | KWAZULU-NATAL | KWAZULU-NATAL | KWAZULU-NATAL | KWAZULU-NATAL | KWAZULU-NATAL | KWAZULU-NATAL | KWAZULU-NATAL | KWAZULU-NATAL | KWAZULU-NATAL | KWAZULU-NATAL | KWAZULU-NATAL | KWAZULU-NATAL | KWAZULU-NATAL | KWAZULU-NATAL | KWAZULU-NATAL | KWAZULU-NATAL | KWAZULU-NATAL | KWAZULU-NATAL | KWAZULU-NATAL | KWAZULU-NATAL | KWAZULU-NATAL | KWAZULU-NATAL | KWAZULU-NATAL | KWAZULU-NATAL | KWAZULU-NATAL | KWAZULU-NATAL | KWAZULU-NATAL | KWAZULU-NATAL | KWAZULU-NATAL | KWAZULU-NAIAL | KWAZULU-NATAL | KWAZULU-NATAL | KWAZULU-NATAL | KWAZULU-NATAL | KWAZULU-NATAL | KWAZULU-NATAL | KWAZULU-NATAL | KWAZULU-NATAL | KWAZULU-NATAL | KWAZULU-NATAL | KWAZULU-NATAL | KWAZULU-NATAL |

12/3/346

KwaZulu-Natal

| KWAZIIII-NATAI | | | • | |
|----------------|----------|------|----------|--|
| 2000 | GS | 819 | 33 | NOGS000000000081900033 |
| KWAZULU-NATAL | 95 | 819 | 34 | |
| KWAZULU-NATAL | 55 | 819 | 35 | N0GS000000000081900035 |
| KWAZULU-NATAL | 65 | 819 | 36 | N0GS000000000081900036 |
| KWAZULU-NATAL | GS | 830 | 4 | N0GS00000000083000004 |
| KWAZULU-NATAL | 89 | 088 | 8 | NOGS00000000083000008 |
| KWAZULU-NATAL | GS | 088 | 6 | NOGS000000000083000000 |
| KWAZULU-NATAL | GS GS | 833 | 0 | |
| KWAZULU-NATAL | GS | 833 | 1 | N0GS00000000083300001 |
| KWAZULU-NATAL | GS | 833 | 2 | NOGS00000000083300002 |
| KWAZULU-NATAL | GS | 883 | 3 | NOGS00000000083300003 |
| KWAZULU-NATAL | GS | 833 | 4 | N0GS000000000083300004 |
| KWAZULU-NATAL | GS | 833 | 5 | NOGS00000000083300005 |
| KWAZULU-NATAL | GS GS | 833 | 9 | NOGS00000000083300006 |
| KWAZULU-NATAL | GS GS | 833 | 8 | N0GS00000000083300008 |
| KWAZULU-NATAL | GS | 883 | 12 | N0GS000000000083300012 |
| KWAZULU-NATAL | GS | 837 | 1 | N0GS00000000083700001 |
| KWAZULU-NATAL | GS | 837 | 2 | N0GS00000000083700002 |
| KWAZULU-NATAL | 65 | 837 | 3 | NOGS000000000083700003 |
| KWAZULU-NATAL | GS | 837 | 4 | N0GS00000000083700004 |
| KWAZULU-NATAL | GS | 837 | 5 | |
| KWAZULU-NATAL | GS | 837 | 9 | |
| KWAZULU-NATAL | GS | 928 | 0 | _ |
| KWAZULU-NATAL | GS | 856 | 1 | NOGS000000000085600001 |
| KWAZULU-NATAL | GS | 856 | 2 | N0GS000000000085600002 |
| KWAZULU-NATAL | GS | 857 | 0 | |
| KWAZULU-NATAL | GS | 857 | 2 | |
| KWAZULU-NATAL | GS | 857 | 3 | NOGS00000000085700003 |
| KWAZULU-NATAL | 65 | 857 | 4 | |
| KWAZUIII-NATAI | 55 | 857 | . L | |
| NAVATILI-NATAL | 3 | 25.7 | 9 | NOGS000000000000000000000000000000000000 |
| KWAZOLO-INATAL | 55 | 000 | 0 1 | PODGE 18000000000000000000000000000000000000 |
| NWAZOLU-NATAL | 55 | 150 | , | /0000/00000000000000000000000000000000 |
| KWAZULU-NATAL | 65 | 750 | × 0 | NOGSCOOLS AND CONTRACTOR OF THE CONTRACTOR OF TH |
| NWAZOLO-INATAL | SB 33 | 700 | 9 | |
| KWAZULU-NATAL | 85 | 85/ | 10 11 | NOC5000000000085/00010 |
| NWAZULU-INATAL | S.S. | 967 | 11 | NOC5000000000000570001.1 |
| NWAZOLU-INALAL | Sp. | 100 | 717 | NOGEOGGGGGGGGGGGGGGGGGGGGGGGGGGGGGGGGGG |
| KWAZULU-NATAL | gs gs | /58 | 13 | NUGS00000000085 /00013 |
| KWAZULU-NAIAL | 25 | /58 | 14 | |
| KWAZULU-NATAL | GS | 857 | 15 | _ |
| KWAZULU-NATAL | GS | 857 | 16 | N0GS000000000085700016 |
| KWAZULU-NATAL | GS | 857 | 17 | |
| KWAZULU-NATAL | GS | 857 | 18 | |
| KWAZULU-NATAL | GS | 857 | 19 | N0GS000000000085700019 |
| KWAZULU-NATAL | GS | 857 | 20 | NOGS000000000085700020 |
| KWAZULU-NATAL | 68 | 458 | 22 | N0GS000000000085700022 |
| KWAZULU-NATAL | 68 | 458 | 23 | N0GS000000000085700023 |
| KWAZULU-NATAL | GS | 868 | 4 | |
| KWAZULU-NATAL | GS | 506 | 0 | NOGS000000000000500000 |
| KWAZULU-NATAL | 68 | 506 | 1 | NOGS000000000090500001 |
| KWAZULU-NATAL | 59 | 506 | 5 | |
| KWAZULU-NATAL | 65 | 506 | 9 | NOGS000000000000500N |
| KWAZULU-NATAL | 65 | 911 | 0 | N0GS00000000001100000 |
| KWAZULU-NATAL | GS. | 911 | 1 | N0GS00000000001100001 |
| MAZIIII.NATAI | 55 | 911 | 3 | NOGS0000000000011000003 |

| PROVINCE | REGISTRATION DISTRICT | FARM NUMBER | PORTION NUMBER | LA CODE |
|---------------|-----------------------|-------------|----------------|------------------------|
| KWAZULU-NATAL | 95 | | 17 | N0GS00000000102300017 |
| KWAZULU-NATAL | 99 | 1027 | 0 | N0GS00000000102700000 |
| KWAZULU-NATAL | 95 | 1027 | 1 | N0GS00000000102700001 |
| KWAZULU-NATAL | 99 | 1027 | 2 | N0GS00000000102700002 |
| KWAZULU-NATAL | 95 | 1027 | 3 | N0GS00000000102700003 |
| KWAZULU-NATAL | 95 | 1027 | 7 | N0GS00000000102700004 |
| KWAZULU-NATAL | GS | 1027 | S | N0GS00000000102700005 |
| KWAZULU-NATAL | GS | 1027 | 9 | N0GS00000000102700006 |
| KWAZULU-NATAL | GS | 1027 | 7 | N0GS00000000102700007 |
| KWAZULU-NATAL | GS | 1027 | 8 | N0GS00000000102700008 |
| KWAZULU-NATAL | GS | 1027 | 6 | N0GS00000000102700009 |
| KWAZULU-NATAL | GS | 1027 | 01 | N0GS00000000102700010 |
| KWAZULU-NATAL | GS | 1027 | 11 | N0GS00000000102700011 |
| KWAZULU-NATAL | GS | 1027 | 12 | N0GS00000000102700012 |
| KWAZULU-NATAL | GS | 1027 | 13 | N0GS00000000102700013 |
| KWAZULU-NATAL | GS | 1033 | ı | N0GS00000000103300001 |
| KWAZULU-NATAL | GS | 1033 | | N0GS00000000103300002 |
| KWAZULU-NATAL | GS | 1033 | | N0GS00000000103300003 |
| KWAZULU-NATAL | GS | 1033 | | N0GS00000000103300006 |
| KWAZULU-NATAL | GS | 1033 | | N0GS00000000103300007 |
| KWAZULU-NATAL | GS. | 1033 | 8 | N0GS00000000103300008 |
| KWAZULU-NATAL | es S | 1033 | | NOGS00000000103300009 |
| KWAZULU-NATAL | GS | 1033 | 1 | N0GS00000000103300010 |
| WAZULU-NATAL | GS | 1033 | | NOGS00000000103300013 |
| KWAZULU-NATAL | GS | 1033 | | N0GS00000000103300014 |
| KWAZULU-NATAL | 99 | 1033 | 15 | N0GS00000000103300015 |
| KWAZULU-NATAL | 95 | 1033 | 19 | N0GS00000000103300019 |
| KWAZULU-NATAL | GS GS | 1033 | | N0GS00000000103300020 |
| KWAZULU-NATAL | 65 | 1039 | 0 | N0GS00000000103900000 |
| KWAZULU-NATAL | 99 | 1039 | T | N0GS00000000103900001 |
| KWAZULU-NATAL | GS | 1039 | | N0GS00000000103900002 |
| KWAZULU-NATAL | GS | 1039 | | N0GS00000000103900003 |
| KWAZULU-NATAL | GS | 1039 | | N0GS00000000103900004 |
| KWAZULU-NATAL | GS | 1039 | | N0GS00000000103900005 |
| KWAZULU-NATAL | GS | 1039 | 9 | N0GS00000000103900006 |
| KWAZULU-NATAL | GS | 1039 | | N0GS00000000103900007 |
| KWAZULU-NATAL | GS | 1039 | | N0GS0000000103900008 |
| KWAZULU-NATAL | GS | 1039 | | N0GS00000000103900009 |
| KWAZULU-NATAL | GS | 1039 | | N0GS00000000103900010 |
| KWAZULU-NATAL | GS | 1039 | | N0GS0000000103900011 |
| KWAZULU-NATAL | 3 5 | 1039 | 12 | N0GS00000000103900012 |
| KWAZULU-NATAL | 25 | 1039 | | NUCSUUOUUUUUUUUSAUUUTS |
| KWAZULU-NATAL | 65 | 1039 | | N0GS00000000103900014 |
| KWAZULU-NATAL | 55 | 1039 | | NUCSUNOUNUINISANNIS |
| KWAZULU-NATAL | GS | 1039 | | N0GS00000000103900016 |
| KWAZULU-NATAL | GS | 1039 | | N0GS00000000103900017 |
| KWAZULU-NATAL | 95 | 1040 | | N0GS00000000104000000 |
| KWAZULU-NATAL | GS | 1040 | | N0GS00000000104000001 |
| KWAZULU-NATAL | GS | 1040 | | N0GS00000000104000002 |
| KWAZULU-NATAL | GS | 1040 | 3 | N0GS00000000104000003 |
| KWAZULU-NATAL | 65 | 1040 | | N0GS000000001040000004 |
| KWAZULU-NATAL | 65 | 1040 | | N0GS00000000104000005 |
| KWAZULU-NATAL | GS | 1040 | 9 | N0GS00000000104000006 |
| KWAZULU-NATAL | 95 | 1040 | | N0GS00000000104000007 |
| | Ü | 1040 | • | |

| \vdash | 4 NOGS0000000 | 1 NOGSOOOOOOO | 3 NOGSOOOOOOO | 4 NOGS00000000 | _ | 0 NOGS00000000 | 3 NOGSOOOOOOO | 4 NOGS00000000 | _ | 6 NOGS00000000 | _ | 8 NOGSOOOOOOO | _ | _ | 17 NOGS00000000 | | | 20 NOGSOOOOOOO | _ | | | - | 32 NOGSOOOOOO | _ | 34 N0GS0000000 | | 36 NOGSOOOOOOOO | | _ | 1 NOGS00000000 | | 0 NOGS0000000 | JOOOOOOOOOOOOOOOOOOOOOOOOOOOOOOOOOOOOO | - | 2 NOGS0000000 | 3 NOGS0000000 | | 5 NOGS0000000 | | 44 NOCSOOOOOO | _ | | 211 NOGSOOGHUN | - | 21 NOGS00000000 123 NOGS00000000 124 NOGS00000000 |
|-----------------------------------|----------------------|----------------------|-----------------------|----------------------|------------------------|-----------------------|-----------------------|-----------------------|-----------------------|------------------------|------------------------|-----------------------|-----------------------|------------------------|------------------------|-----------------------|----------------------|---|----------------------|----------------------|-----------------------|-----------------------|-----------------------|-----------------------|------------------------|----------------------|----------------------|-----------------------|------------------------|-----------------------|-----------------------|----------------------|--|-----------------------|------------------------|-----------------------|-----------------------|----------------------|------------------------|------------------------|----------------------|---------------------|--|--------------------------|---|
| SER PORTION NUMBER | 911 | 912 | 912 | 912 | 912 | 916 | 916 | 929 | 929 | 929 | 929 | 929 | 929 | 929 | 929 | 929 | 929 | 929 | 929 | 929 | 929 | 929 | 928 | 929 | 929 | 929 | 676 | 929 | 938 | 938 | 938 | 949 | 949 | 964 | 964 | 964 | 964 | 964 | 964 | 964 | 1033 | 1077 | 107 | 1258 | 1258 1258 |
| FARM NUMBER | | | | 7 | | | | | | | | | | - 12 | - 5 | | | | | | | | | 0 | | | | | | 8 - | | | | | | | 5 4 | | | | | 500 1 | | | |
| REGISTRATION DISTRICT | GS | 98 | es es | 65 | GS | SS | es es | GS | GS | GS | es | GS | SS | GS | GS | 65 | es es | GS | 65 | 65 | 65 | GS | 65 | 6S | 65 | GS | 3 | es es | GS | GS | GS | GS GS | SS GS | gg | GS | 65 | GS | es | 65 | 65 | 50 | 59 | 3 | 35 | 65 |
| PROVINCE | KWAZULU-NATAL | KWAZULU-NATAL | KWAZULU-NATAL | KWAZULU-NATAL | KWAZULU-NATAL | KWAZULU-NATAL | KWAZULU-NATAL | KWAZULU-NATAL | KWAZULU-NATAL | KWAZULU-NATAL | KWAZULU-NATAL | KWAZULU-NATAL | KWAZULU-NATAL | KWAZULU-NATAL | KWAZULU-NATAL | KWAZULU-NATAL | KWAZULU-NATAL | KWAZULU-NATAL | KWAZULU-NATAL | KWAZULU-NATAL | KWAZULU-NATAL | KWAZULU-NATAL | KWAZULU-NATAL | KWAZULU-NATAL | KWAZULU-NATAL | KWAZULU-NATAL | KWAZULU-NATAL | KWAZULU-NATAL | KWAZULU-NATAL | KWAZULU-NATAL | KWAZULU-NATAL | KWAZULU-NATAL | KWAZULU-NATAL | KWAZULU-NATAL | KWAZULU-NATAL | KWAZULU-NATAL | KWAZULU-NATAL | KWAZULU-NATAL | KWAZULU-NATAL | KWAZULU-NATAL | KWAZULU-INATAI | KWAZUIII-NATAI | יייייייייייייייייייייייייייייייייייייי | KWAZIIII-NATAI | KWAZULU-NATAL KWAZULU-NATAL |
| П | 000012 | 000013 | 000016 | 000017 | 000018 | 000019 | 00000 | .00001 | .00003 | .00004 | .00005 | 00006 | 000019 | .00023 | .00025 | .00026 | .00027 | 00028 | 00031 | .00032 | 98000 | .00037 | 00038 | 000040 | .00041 | .00044 | 00047 | 00064 | 00067 | 00000 | 100001 | 200002 | 00003 | 00000 | 90000 | 100007 | 100008 | 60000 | 000010 | 00011 | 00012 | 00013 | 11000 | 100015 | 00015 |
| LPI CODE | N0GS0000000010400001 | NGSS0000000104000013 | NOGS00000000104000016 | N0GS0000000010400001 | NOGS000000000104000018 | NOGS00000000104000019 | NOGS00000000104100000 | N0GS00000000104100001 | N0GS00000000104100003 | NOGS000000000104100004 | N0GS000000000104100005 | NGGS00000000104100006 | NOGS00000000104100019 | NOGS000000000104100023 | N0GS000000000104100025 | N0GS00000000104100026 | N0GS0000000010410002 | NGSS00000000104100028 NNGS0000000104100029 | NOGS0000000010410003 | N0GS0000000010410003 | NOGS00000000104100036 | NOGS00000000104100037 | NOGS00000000104100038 | N0GS00000000104100040 | N0GS000000000104100042 | N0GS0000000010410004 | NGGS0000000010410004 | NOGS00000000104100062 | N0GS000000000104100067 | N0GS00000000104200000 | NOGS00000000010420000 | N0GS0000000010420000 | NOGS00000000104200003 NOGS00000000104200003 | N0GS00000000104200005 | N0GS000000000104200006 | N0GS00000000104200007 | N0GS00000000104200008 | N0GS0000000010420000 | N0GS000000000104200010 | NOG-S00000000010420001 | NOGS0000000010420012 | NOGS000000010420001 | *000000000000 | NOG SOCIODO CONTROL DATA | NOGS00000000104200015 NOGS0000000104200016 |
| PORTION NUMBER | | 13 | | | | 13 | | 1 | _ | | | 9 12 | _ | | | \perp | | 28 | _ | 32 | 36 | - | - 12 | 40 | | _ | _ | 64 | ┺ | 0 | | | 20 | | 9 | | | _ | | 11 ; | ┸ | 4 | 1 | | 15 |
| | 1040 | 1040 | 1040 | 1040 | 1040 | 1040 | 1041 | 1041 | 1041 | 1041 | 1041 | 1041 | 1041 | 1041 | 1041 | 1041 | 1041 | 1041 | 1041 | 1041 | 1041 | 1041 | 1041 | 1041 | 1041 | 1041 | 1041 | 1041 | 1041 | 1042 | 1042 | 1042 | 1042 | 1042 | 1042 | 1042 | 1042 | 1042 | 1042 | 1042 | 1042 | 1042 | 74OT | 1042 | 1042 |
| REGISTRATION DISTRICT FARM NUMBER | GS | 65 | 65 | 65 | GS | gs | gs | GS | GS | GS | GS | GS | SS GS | GS | GS | GS | GS | GS | es es | 95 | 65 | GS | 65 | GS GS | 65 | GS | 3 3 | GS | GS | GS | GS | GS | 25 | gg | GS | 65 | GS | GS | GS | S | 55 | 35 | 3 | 35 | 65 |
| 8 | | | 1 | | - 1 | | | | | | | | | | | | | | | 1 | ıl | - 1 | - 1 | | | 1 | - 1 | | | . 1 | . 1 | - 1 | - 1 | 1 | ıl | . 1 | - 1 | - 1 | | | | | - 1 | | |

| N DISTRICT | EARM NIIMBER DORTION NI | ORTION NI IMBER | IBICODE | DROVINCE | REGISTRATION DISTRICT | EARM MIMBER | PORTION NI IMBER | IDICODE |
|------------|-------------------------|-----------------|--|----------------|--|-------------|------------------|--|
| DIST NICE | 1050 | | JUUSSUN | KWAZIIII-NATAI | REGISTRATION DISTRICT | 1258 | × | NDGSOOOOOOO 25800128 |
| | 1050 | 7 | NOGS000000000000000000000000000000000000 | KWAZIIII-NATAI | 55 | 1260 | | 16500000001250001 |
| | 1050 | 8 | N0GS00000000000000000000000000000000000 | KWAZULU-NATAL | 65 | 1260 | N C | N0GS0000000126000002 |
| | 1050 | 11 | NOGS00000000105000011 | KWAZULU-NATAL | 65 | 1260 | N S | N0GS00000000126000003 |
| S | 1050 | 12 | N0GS00000000105000012 | KWAZULU-NATAL | 65 | 1260 | 4 N | N0GS00000000126000004 |
| | 1050 | 13 | N0GS00000000105000013 | KWAZULU-NATAL | CS GS | 1260 | N S | N0GS00000000126000005 |
| S | 1050 | 14 | N0GS00000000105000014 | KWAZULU-NATAL | GS | 1260 | 9 PK | N0GS00000000126000006 |
| | 1050 | 15 | N0GS00000000105000015 | KWAZULU-NATAL | GS | 1260 | N Z | N0GS000000000126000007 |
| S | 1050 | 19 | N0GS00000000105000019 | KWAZULU-NATAL | GS | 1260 | _ | N0GS0000000126000008 |
| | 1050 | 20 | N0GS0000000105000020 | KWAZULU-NATAL | GS | 1260 | 10 NC | N0GS00000000126000010 |
| | 1050 | 21 | N0GS0000000105000021 | KWAZULU-NATAL | GS | 1260 | 11 NC | N0GS00000000126000011 |
| S | 1050 | 22 | N0GS00000000105000022 | KWAZULU-NATAL | GS | 1265 | 2 NC | N0GS00000000126500002 |
| S | 1050 | 23 | N0GS00000000105000023 | KWAZULU-NATAL | GS | 1265 | 3 NC | N0GS00000000126500003 |
| S | 1050 | 24 | N0GS00000000105000024 | KWAZULU-NATAL | GS | 1265 | 4 NC | N0GS00000000126500004 |
| S | 1050 | 25 | N0GS00000000105000025 | KWAZULU-NATAL | GS | 1265 | 5 NC | N0GS00000000126500005 |
| S | 1050 | 26 | N0GS00000000105000026 | KWAZULU-NATAL | GS | 1265 | 9 | NOGS00000000126500006 |
| S | 1050 | 27 | N0GS00000000105000027 | KWAZULU-NATAL | GS | 1265 | N Z | NOGS00000000126500007 |
| 2 | 1050 | 28 | N0GS00000000105000028 | KWAZULU-NATAL | GS | 1265 | N 8 | N0GS00000000126500008 |
| 5 | 1050 | 29 | N0GS000000000105000029 | KWAZULU-NATAL | GS | 1265 | N 6 | N0GS00000000126500009 |
| 5 | 1050 | 32 | N0GS00000000105000032 | KWAZULU-NATAL | GS | 1265 | 10 NC | NOGS00000000126500010 |
| S | 1050 | 33 | N0GS00000000105000033 | KWAZULU-NATAL | GS | 1265 | 11 NC | N0GS00000000126500011 |
| S | 1050 | 35 | N0GS00000000105000035 | KWAZULU-NATAL | GS | 1265 | 12 N(| NOGS00000000126500012 |
| S | 1050 | 36 | N0GS00000000105000036 | KWAZULU-NATAL | GS | 1265 | 13 NC | NOGS00000000126500013 |
| S | 1050 | 37 | N0GS00000000105000037 | KWAZULU-NATAL | GS | 1266 | O | N0GS00000000126600000 |
| 2 | 1050 | 38 | N0GS00000000105000038 | KWAZULU-NATAL | GS | 1266 | 2 NC | N0GS000000000126600002 |
| 2 | 1050 | 40 | NOGS00000000105000040 | KWAZULU-NATAL | GS | 1266 | 4 NC | N0GS00000000126600004 |
| S | 1050 | 41 | N0GS00000000105000041 | KWAZULU-NATAL | GS | 1266 | S S | N0GS000000000126600005 |
| S | 1050 | 44 | N0GS00000000105000044 | KWAZULU-NATAL | GS | 1266 | N Z | N0GS00000000126600007 |
| 2 | 1050 | 45 | N0GS00000000105000045 | KWAZULU-NATAL | GS | 1266 | N 8 | N0GS00000000126600008 |
| S | 1050 | 46 | N0GS00000000105000046 | KWAZULU-NATAL | 65 | 1266 | N 6 | NOGS00000000126600009 |
| S | 1050 | 47 | N0GS000000000105000047 | KWAZULU-NATAL | GS | 1266 | 10 NG | N0GS000000000126600010 |
| S | 1050 | 48 | N0GS00000000105000048 | KWAZULU-NATAL | GS | 1266 | 15 NC | N0GS00000000126600015 |
| S | 1050 | 49 | N0GS00000000105000049 | KWAZULU-NATAL | GS | 1266 | 16 NC | N0GS00000000126600016 |
| S | 1051 | 0 | N0GS00000000105100000 | KWAZULU-NATAL | GS | 1266 | _ | N0GS00000000126600017 |
| S | 1051 | 1 | N0GS00000000105100001 | KWAZULU-NATAL | GS | 1266 | _ | N0GS00000000126600018 |
| S | 1051 | 2 | N0GS0000000105100002 | KWAZULU-NATAL | GS | 1266 | _ | N0GS00000000126600019 |
| S | 1051 | 3 | N0GS00000000105100003 | KWAZULU-NATAL | GS | 1266 | - 1 | N0GS00000000126600020 |
| S | 1051 | 4 | N0GS00000000105100004 | KWAZULU-NATAL | GS | 1266 | | N0GS00000000126600022 |
| S | 1051 | 5 | Ц | KWAZULU-NATAL | GS | 1266 | _ | N0GS00000000126600023 |
| | 1051 | 9 | _ | KWAZULU-NATAL | GS | 1266 | _ | N0GS00000000126600024 |
| | 1051 | × 0 | N0GS00000000105100008 | KWAZULU-NATAL | SB | 1266 | | N0G50000000126600025 |
| | 1001 | 10 | NOGS00000000103100003 | KWAZOLO-INATAL | 55 | 1268 | N 07 | NOGSOOOOOOOT36800028 |
| | 1017 | 11 | NOC5000000000103100010 | MANAZOEO-INCIA | 50 | 1300 | - | SGSCOSCOCCOSCOSCOSCOSCOSCOSCOSCOSCOSCOSCOS |
| | 1001 | 11 | NOGSCOODOOOTOSTOOTT | VWAZOLO-IVATAL | 85 | 1200 | 7 7 | NOGSCOOOCOCTZ88COOCT |
| | 1001 | 17 | NOGSOOOOOOOOOOOOOOOOOOOOOOOOOOOOOOOOOOO | KWAZULII NATAL | 50 | 1200 | 2 6 | NOG SOOOOOOOOOOOOOOOOOOOOOOOOOOOOOOOOOOO |
| | 1001 | 14 | NOGS00000000103100014 | KWAZULI-NATAI | 55 | 1268 | D A | NOGS0000000128800003 |
| | 1069 | 30 | N0GS00000000106900030 | KWAZULU-NATAL | es e | 1268 | N S | N0GS00000000126800005 |
| | 1072 | 0 | N0GS00000000107200000 | KWAZULU-NATAL | 98 | 1268 | N 9 | NOGS000000000126800006 |
| | 1074 | 0 | N0GS00000000107400000 | KWAZULU-NATAL | GS | 1268 | N Z | N0GS00000000126800007 |
| | 1074 | 1 | N0GS00000000107400001 | KWAZULU-NATAL | 65 | 1268 | N 8 | N0GS00000000126800008 |
| .5 | 1074 | 2 | N0GS00000000107400002 | KWAZULU-NATAL | SS | 1268 | N 6 | NOGS000000000126800009 |
| | 1074 | 3 | N0GS00000000107400003 | KWAZULU-NATAL | S9 | 1268 | 10 NC | NOGS00000000126800010 |
| S | 1074 | 4 | 11 | KWAZULU-NATAL | GS GS | 1268 | 11 NG | N0GS00000000126800011 |
| S | 1074 | 5 | N0GS00000000107400005 | KWAZULU-NATAL | GS | 1268 | 12 NG | N0GS00000000126800012 |
| | | | | | | | | |

| PORTION NUMBER LPI CODE | | 15 N0GS0000000126800015 | 16 N0GS0000000126800016 | | 19 N0GS00000000126800019 | 20 N0GS0000000126800020 | 0 N0GS000000012700000 | 1 N0GS0000000127000001 | 2 N0GS0000000127000002 | 3 N0GS0000000127000003 | 4 N0GS0000000127000004 | 5 N0GS0000000127000005 | 6 N0GS0000000127000006 | 7 N0GS0000000127000007 | 8 N0GS0000000127000008 | 0 N0GS0000000127400000 | | 2 N0GS0000000127400002 | 5 N0GS0000000127400005 | 6 N0GS0000000127400006 | 1 NOGS0000000127800001 | 2 NOGS0000000127800002 | 3 NOGS0000000127800003 | 5 NOGS0000000127800005 | 6 N0GS0000000127800006 | 7 N0GS0000000127800007 | 8 N0GS0000000127800008 | 9 N0GS0000000127800009 | 0 N0GS0000000127800000 | 12 NOGS00000000116900012 | 29 NOGS00000000122200029 | 11 N0GS0000000127800011 | 2 N0GS0000000127900002 | 1 N0GS0000000128200001 | 2 N0GS0000000128200002 | 3 N0GS0000000128200003 | 4 N0GS00000000128200004 | 5 N0GS0000000128200005 | 6 N0GS0000000128200006 | 7 N0GS0000000128200007 | 8 N0GS0000000128200008 | 9 N0GS0000000128200009 | | 11 N0GS0000000128200011 | 12 N0GS0000000128200012 | 13 N0GS0000000128200013 | 14 N0GS00000000128200014 | 21 N0GS0000000128200021 | 22 N0GS0000000128200022 | | _ | | | 28 N0GS00000000128200028 | 29 N0GS00000000128200029 |
|-----------------------------------|----------------------|-------------------------|-------------------------|-----------------------|--------------------------|-------------------------|-----------------------|------------------------|------------------------|------------------------|------------------------|------------------------|------------------------|------------------------|------------------------|------------------------|-----------------------|------------------------|------------------------|------------------------|------------------------|------------------------|------------------------|------------------------|------------------------|------------------------|------------------------|------------------------|------------------------|--------------------------|--------------------------|-------------------------|------------------------|------------------------|------------------------|------------------------|-------------------------|------------------------|------------------------|------------------------|------------------------|------------------------|-----------------------|-------------------------|-------------------------|-------------------------|--------------------------|-------------------------|-------------------------|-----------------------|------------------------|-----------------------|-----------------------|--------------------------|--------------------------|
| FARM NUMBER PORTI | 1268 | 1268 | 1268 | 1268 | 1268 | 1268 | 1270 | 1270 | 1270 | 1270 | 1270 | 1270 | 1270 | 1270 | 1270 | 1274 | 1274 | 1274 | 1274 | 1274 | 1278 | 1278 | 1278 | 1278 | 1278 | 1278 | 1278 | 1278 | 1278 | 1169 | 1222 | 1278 | 1279 | 1282 | 1282 | 1282 | 1282 | 1282 | 1282 | 1282 | 1282 | 1282 | 1282 | 1282 | 1282 | 1282 | 1282 | 1282 | 1282 | 1282 | 1282 | 1282 | 1282 | 1282 | 1282 |
| REGISTRATION DISTRICT | GS | 68 | 65 | GS | GS | 65 | GS | GS | GS | GS | GS | GS | GS | GS | GS | GS | GS | GS | GS | GS | 68 | 89 | GS | GS | GS | GS | 65 | 89 | 65 | GS GS | GS | GS | GS GS | GS | GS | GS | 65 | GS | GS | GS | GS | GS | 68 | 89 | 65 | 65 | GS | | 65 | GS | GS | GS | 65 | 65 | GS |
| PROVINCE | KWAZULU-NATAL | KWAZULU-NATAL | KWAZULU-NATAL | KWAZULU-NATAL | KWAZULU-NATAL | KWAZULU-NATAL | KWAZULU-NATAL | KWAZULU-NATAL | KWAZULU-NATAL | KWAZULU-NATAL | KWAZULU-NATAL | KWAZULU-NATAL | KWAZULU-NATAL | KWAZULU-NATAL | KWAZULU-NATAL | KWAZULU-NATAL | KWAZULU-NATAL | KWAZULU-NATAL | KWAZULU-NATAL | KWAZULU-NATAL | KWAZULU-NATAL | KWAZULU-NATAL | KWAZULU-NATAL | KWAZULU-NATAL | KWAZULU-NATAL | KWAZULU-NATAL | KWAZULU-NATAL | KWAZULU-NATAL | KWAZULU-NATAL | KWAZULU-NATAL | KWAZULU-NATAL | KWAZULU-NATAL | KWAZULU-NATAL | KWAZULU-NATAL | KWAZULU-NATAL | KWAZULU-NATAL | KWAZULU-NATAL | KWAZULU-NATAL | KWAZULU-NATAL | KWAZULU-NATAL | KWAZULU-NATAL | KWAZULU-NATAL | KWAZULU-NATAL | KWAZULU-NATAL | KWAZULU-NATAL | KWAZULU-NATAL | KWAZULU-NATAL | KWAZULU-NATAL | KWAZULU-NATAL | KWAZULU-NATAL | KWAZULU-NATAL | KWAZULU-NATAL | KWAZULU-NATAL | KWAZULU-NATAL | KWAZULU-NATAL |
| LPI CODE | N0GS0000000107400006 | N0GS00000000107400007 | N0GS00000000107400008 | N0GS00000000107700000 | N0GS00000000107700001 | N0GS00000000107700002 | N0GS00000000107700003 | N0GS00000000107700004 | N0GS00000000107700008 | N0GS00000000107700009 | N0GS00000000107700010 | N0GS00000000107700011 | N0GS00000000107700012 | N0GS00000000107700013 | N0GS00000000107700014 | N0GS00000000107700015 | N0GS00000000107700017 | N0GS00000000107700018 | N0GS00000000107700019 | N0GS00000000107700020 | N0GS00000000107700022 | N0GS00000000107700023 | N0GS00000000107700024 | N0GS00000000107700025 | N0GS00000000107700026 | N0GS00000000107700027 | N0GS000000000107700028 | N0GS00000000107700029 | N0GS00000000107700030 | N0GS00000000107700031 | N0GS00000000107700032 | N0GS00000000107700034 | N0GS00000000107700035 | N0GS00000000107700037 | N0GS00000000107700038 | N0GS000000000107700039 | N0GS00000000107700040 | N0GS00000000107700041 | N0GS00000000107700042 | N0GS00000000107700043 | N0GS0000000107700044 | N0GS00000000107700045 | N0GS00000000107700047 | N0GS00000000107700048 | N0GS00000000107700049 | N0GS00000000107700050 | N0GS00000000107700051 | N0GS00000000107700052 | N0GS00000000107700053 | N0GS00000000107700054 | N0GS000000000107700055 | N0GS00000000107700056 | N0GS00000000107700058 | N0GS00000000107700059 | N0GS00000000108100000 |
| RM NUMBER PORTION NUMBER | 1074 6 | 1074 | 1074 8 | 1077 0 | 1077 | 1077 | 1077 3 | 1077 4 | 1077 8 | 1077 | 1077 10 | 1077 | 1077 12 | 1077 13 | | | | 1077 | | | | | | | | | 1077 28 | | 1077 30 | 1077 | | 1077 34 | , | | 1077 38 | | 1077 | , | 1077 | 1077 43 | | 1077 | 7 | 1077 | | | 1077 51 | 1077 52 | 1077 53 | 1077 54 | 1077 55 | | | 1077 59 | 1081 0 |
| REGISTRATION DISTRICT FARM NUMBER | GS | 65 | 65 | GS | 65 | GS GS | GS | GS | GS | GS | GS | GS | GS | GS | GS | GS | GS | GS | GS | GS | GS | GS | GS | GS | 65 | GS | 65 | 65 | 65 | GS | GS | GS | GS | GS | GS | GS | GS | GS | GS | GS | GS | GS | 65 | 65 | 65 | 65 | 65 | 65 | GS | GS | 65 | 65 | 65 | 95 | GS |
| PROVINCE | KWAZULU-NATAL | KWAZULU-NATAL | KWAZULU-NATAL | KWAZULU-NATAL | KWAZULU-NATAL | KWAZULU-NATAL | KWAZULU-NATAL | KWAZULU-NATAL | KWAZULU-NATAL | KWAZULU-NATAL | KWAZULU-NATAL | KWAZULU-NATAL | KWAZULU-NATAL | KWAZULU-NATAL | KWAZULU-NATAL | KWAZULU-NATAL | KWAZULU-NATAL | KWAZULU-NATAL | KWAZULU-NATAL | KWAZULU-NATAL | KWAZULU-NATAL | KWAZULU-NATAL | KWAZULU-NATAL | KWAZULU-NATAL | KWAZULU-NATAL | KWAZULU-NATAL | KWAZULU-NATAL | KWAZULU-NATAL | KWAZULU-NATAL | KWAZULU-NATAL | KWAZULU-NATAL | KWAZULU-NATAL | KWAZULU-NATAL | KWAZULU-NATAL | KWAZULU-NATAL | KWAZULU-NATAL | KWAZULU-NATAL | KWAZULU-NATAL | KWAZULU-NATAL | KWAZULU-NATAL | KWAZULU-NATAL | KWAZULU-NATAL | KWAZULU-NATAL | KWAZULU-NATAL | KWAZULU-NATAL | KWAZULU-NATAL | KWAZULU-NATAL | KWAZULU-NATAL | KWAZULU-NATAL | KWAZULU-NATAL | KWAZULU-NATAL | KWAZULU-NATAL | KWAZULU-NATAL | KWAZULU-NATAL | KWAZULU-NATAL |

| DROVINCE | REGISTRATION DISTRICT | EARM MIMBER | POPTION NI IMBER | IDICODE |
|----------------|-----------------------|-------------|------------------|------------------------|
| KWAZULU-NATAL | SS | 1283 | 0 | N0GS00000000128300000 |
| KWAZULU-NATAL | 65 | 1283 | 2 | N0GS00000000128300002 |
| KWAZULU-NATAL | 65 | 1283 | 5 | N0GS00000000128300005 |
| KWAZULU-NATAL | 99 | 1285 | 1 | N0GS00000000128500001 |
| KWAZULU-NATAL | GS | 1285 | 2 | N0GS00000000128500002 |
| KWAZULU-NATAL | GS | 1285 | 3 | N0GS00000000128500003 |
| KWAZULU-NATAL | GS | 1285 | 4 | N0GS00000000128500004 |
| KWAZULU-NATAL | GS | 1285 | 5 | N0GS00000000128500005 |
| KWAZULU-NATAL | GS | 1285 | 9 | N0GS00000000128500006 |
| KWAZULU-NATAL | GS | 1285 | 7 | N0GS00000000128500007 |
| KWAZULU-NATAL | GS | 1285 | 8 | N0GS00000000128500008 |
| KWAZULU-NATAL | GS | 1285 | 6 | N0GS00000000128500009 |
| KWAZULU-NATAL | GS | 1285 | 10 | N0GS00000000128500010 |
| KWAZULU-NATAL | GS | 1285 | 11 | N0GS00000000128500011 |
| KWAZULU-NATAL | GS | 1285 | 14 | N0GS00000000128500014 |
| KWAZULU-NATAL | GS | 1285 | 15 | N0GS00000000128500015 |
| KWAZULU-NATAL | GS | 1285 | 17 | N0GS00000000128500017 |
| KWAZULU-NATAL | GS | 1285 | 18 | N0GS00000000128500018 |
| KWAZULU-NATAL | GS | 1285 | 19 | N0GS00000000128500019 |
| KWAZULU-NATAL | 65 | 1285 | 20 | N0GS00000000128500020 |
| KWAZULU-NATAL | 65 | 1285 | 21 | N0GS00000000128500021 |
| KWAZULU-NATAL | GS | 1285 | 22 | N0GS00000000128500022 |
| KWAZULU-NATAL | 95 | 1285 | 23 | N0GS00000000128500023 |
| KWAZULU-NATAL | 92 | 1285 | 24 | N0GS00000000128500024 |
| KWAZULU-NATAL | 65 | 1285 | 26 | N0GS00000000128500026 |
| KWAZULU-NATAL | 65 | 1285 | 27 | N0GS00000000128500027 |
| KWAZULU-NATAL | GS | 1285 | 28 | N0GS00000000128500028 |
| KWAZULU-NATAL | GS | 1285 | 29 | |
| KWAZULU-NATAL | GS | 1285 | 30 | |
| KWAZULU-NATAL | GS | 1285 | 31 | N0GS00000000128500031 |
| KWAZULU-NATAL | GS | 1285 | 32 | N0GS00000000128500032 |
| KWAZULU-NATAL | GS | 1285 | 33 | N0GS00000000128500033 |
| KWAZULU-NATAL | GS | 1285 | 34 | N0GS00000000128500034 |
| KWAZULU-NATAL | GS | 1285 | 35 | |
| KWAZULU-NATAL | GS | 1285 | 36 | |
| KWAZULU-NATAL | GS | 1285 | 37 | N0GS00000000128500037 |
| KWAZULU-NATAL | GS | 1285 | 38 | N0GS00000000128500038 |
| KWAZULU-NATAL | GS | 1285 | 43 | N0GS00000000128500043 |
| KWAZULU-NATAL | GS | 1285 | 44 | N0GS00000000128500044 |
| KWAZULU-NATAL | GS | 1285 | 45 | N0GS00000000128500045 |
| KWAZULU-NATAL | GS | 1285 | 46 | N0GS0000000128500046 |
| KWAZULU-NATAL | \$5 | 1785 | 4/ | NOC500000000128500047 |
| KWAZULU-INATAL | 50 | 1285 | 77 | |
| KWAZULU-NATAL | 50 | 1207 | 00 - | |
| WWAZOLO-IWATAL | 50 | 1221 | 1 | NOC 50000000123100001 |
| KWAZULU-INATAL | 350 | 1921 | 4 п | NOG 50000000123100004 |
| KWAZULU-IWATAL | 55 | 1221 | 0 9 | NOG 50000000123100006 |
| KWAZULU-NATAL | SS | 1291 | 7 | N0GS0000000129100007 |
| KWAZULU-NATAL | GS | 1291 | 80 | N0GS00000000129100008 |
| KWAZULU-NATAL | GS | 1291 | 6 | N0GS00000000129100009 |
| KWAZULU-NATAL | 65 | 1291 | 10 | N0GS00000000129100010 |
| KWAZULU-NATAL | GS | 1291 | 16 | N0GS00000000129100016 |
| KWAZULU-NATAL | GS | 1291 | 18 | N0GS000000000129100018 |
| KWAZULU-NATAL | GS | 1291 | 19 | N0GS000000000129100019 |

| | 08200003 | 08200007 | 38200024 | 08800000 088000001 | 18800001 | 28800002 | J8800004 | 50000880 | 28800002 | 90000880 | 08800010 | 08800011 | 08800013 | 08800014 | 08800015 | 38800016 38800017 | 08800018 | 08800024 | 11900001 | 11900003 | 11900010 | 11900016 | 13400000 | 13400001 | 13400003 | 13400004 | 13400005 | 13400006 | 13400007 | 13400008 | 13400010 | 13400011 | 13400012 | 13400013 | 13400014 | 13400015 | 13400019 | 13400020 | 13400021 | 13400022 | 13400023 | 13400024 | 24200006 | 13600000 | 1350001 | 100000 |
|-----------------------|-----------------------|-----------------------|-----------------------|-----------------------|----------------------|-----------------------|-----------------------|---|---|-----------------------|-----------------------|------------------------|-----------------------|-----------------------|------------------------|-----------------------|-----------------------|------------------------|-----------------------|------------------------|-----------------------|------------------------|-----------------------|-----------------------|-----------------------|-----------------------|-----------------------|-----------------------|-----------------------|------------------------|-----------------------|-----------------------|-----------------------|-----------------------|-----------------------|-----------------------|-----------------------|------------------------|-----------------------|------------------------|-----------------------|-----------------------|------------------------|-----------------------|-----------------------|--------|
| I PI CODE | NOGS00000000108200003 | N0GS00000000108200007 | N0GS00000000108200024 | NOGS00000000108800000 | NUGSUNGONOOTOSSONOOT | NOGSCOOOCOOOTOSSCOOOC | N0GS00000000108800004 | NOGSOOOOOOOOOOOOOOOOOOOOOOOOOOOOOOOOOOO | NOGSOOOOOOOOOOOOOOOOOOOOOOOOOOOOOOOOOOO | N0GS00000000108800009 | N0GS00000000108800010 | N0GS000000000108800011 | N0GS00000000108800013 | N0GS00000000108800014 | N0GS000000000108800015 | NOGS00000000108800016 | N0GS00000000108800018 | N0GS000000000108800024 | N0GS00000000111900001 | N0GS000000000111900003 | N0GS00000000111900010 | N0GS000000000111900016 | N0GS00000000113400000 | N0GS00000000113400001 | N0GS00000000113400003 | N0GS00000000113400004 | N0GS00000000113400005 | N0GS00000000113400006 | N0GS00000000113400007 | NDGS000000001.13400008 | N0GS00000000113400010 | N0GS00000000113400011 | N0GS00000000113400012 | N0GS00000000113400013 | N0G500000000113400014 | N0GS00000000113400015 | N0GS00000000113400019 | N0GS000000000113400020 | N0GS00000000113400021 | N0GS000000000113400022 | N0GS00000000113400023 | N0GS00000000113400024 | N0GS000000000124200006 | N0GS00000000113600000 | NOGS00000000113600001 | |
| PORTION NUMBER | 3 | 7 | 24 | 0 - | 7 | 7 | 4 4 | 0 4 | 2 | 6 | 10 | 11 | 13 | 14 | 15 | TO TO | 18 | 24 | 1 | 3 | 10 | 16 | 0 | 2 | 4 K | 4 | 5 | 9 | 7 | × σ | 10 | 11 | 12 | 13 | 14 | 15 | 19 | 20 | 21 | 22 | 23 | 24 | 9 | 0 | - | |
| FARM NUMBER | 1082 | 1082 | 1082 | 1088 | TOSS | TOSS | T088 | 1000 | 1088 | 1088 | 1088 | 1088 | 1088 | 1088 | 1088 | 1088 | 1088 | 1088 | 1119 | 1119 | 1119 | 1119 | 1134 | 1134 | 1134 | 1134 | 1134 | 1134 | 1134 | 1134 | 1134 | 1134 | 1134 | 1134 | 1134 | 1134 | 1134 | 1134 | 1134 | 1134 | 1134 | 1134 | 1242 | 1136 | 1136 | |
| REGISTRATION DISTRICT | GS | 65 | GS | S | S | 65 | S E | cs s | S | GS | GS | GS | GS | GS | GS | 65 | GS GS | GS | GS | 65 | 95 | GS | GS | 55 | GS GS | GS GS | 65 | GS | GS | 65 | GS | GS | GS | GS | ŝ | 65 | GS | 65 | 92 | 65 | 65 | GS | GS | GS | GS | |
| PROVINCE | IAL | KWAZULU-NATAL | KWAZULU-NATAL | KWAZULU-NATAL | KWAZULU-NAIAL | KWAZULU-NAIAL | KWAZULU-NATAL | KWAZOLU-IWATAL | KWAZIJI II-NATAI | KWAZULU-NATAL | KWAZULU-NATAL | KWAZULU-NATAL | KWAZULU-NATAL | KWAZULU-NATAL | KWAZULU-NATAL | KWAZULU-NATAL | KWAZULU-NATAL | KWAZULU-NATAL | KWAZULU-NATAL | KWAZULU-NATAL | KWAZULU-NATAL | KWAZULU-NATAL | KWAZULU-NATAL | KWAZULU-NATAI | KWAZULU-NATAL | KWAZULU-NATAL | KWAZULU-NATAL | KWAZULU-NATAL | KWAZULU-NATAL | KWAZULU-NATAL | KWAZULU-NATAL | KWAZULU-NATAL | KWAZULU-NATAL | KWAZULU-NATAL | KWAZULU-NATAL | KWAZULU-NATAL | KWAZULU-NATAL | KWAZULU-NATAL | KWAZULU-NATAL | KWAZULU-NATAL | KWAZULU-NATAL | KWAZULU-NATAL | KWAZULU-NATAL | KWAZULU-NATAL | KWAZULU-NATAL | |

| 35 | 1201 | 21 | NOGS00000000129100021 |
|----|--|----|---|
| 9 | 7777 | | |
| GS | 1291 | 23 | N0GS00000000129100023 |
| 65 | 1291 | 26 | _ |
| GS | 1308 | 1 | N0GS00000000130800001 |
| GS | 1308 | 2 | N0GS00000000130800002 |
| GS | 1308 | 4 | |
| GS | 1308 | 5 | _ |
| GS | 1134 | 25 | |
| GS | 1308 | 9 | |
| GS | 1308 | 7 | |
| GS | 1308 | 8 | |
| GS | 1308 | 9 | N0GS000000000130800009 |
| GS | 1308 | 10 | N0GS000000000130800010 |
| GS | 1308 | 11 | N0GS000000000130800011 |
| GS | 1308 | 12 | N0GS000000000130800012 |
| GS | 1308 | 13 | N0GS00000000130800013 |
| GS | 1308 | 15 | N0GS0000000001308000115 |
| GS | 1308 | 16 | N0GS00000000130800016 |
| 65 | 1308 | 17 | N0GS000000000130800017 |
| 68 | 1310 | 1 | N0GS000000000131000000 |
| 65 | 1310 | 2 | N0GS000000000131000000 |
| GS | 1310 | 3 | NOGS00000000131000003 |
| GS | 1310 | 4 | |
| GS | 1310 | 5 | N0GS000000000131000000 |
| GS | 1310 | 6 | NOGS00000000131000006 |
| GS | 1310 | 7 | NOGS000000000131000007 |
| 65 | 1326 | 0 | NOGS000000000132600000 |
| 65 | 1326 | 1 | N0GS000000000132600001 |
| 95 | 1326 | 2 | N0GS000000000132600002 |
| GS | 1326 | 3 | NOGS000000000132600003 |
| GS | 1328 | 0 | N0GS00000000132800000 |
| GS | 1328 | 1 | NOGS000000000132800001 |
| GS | 1328 | 2 | N0GS00000000132800002 |
| GS | 1328 | 3 | N0GS000000000132800003 |
| GS | 1328 | 4 | N0GS00000000132800004 |
| GS | 1328 | 5 | |
| GS | 1328 | 9 | |
| GS | 1328 | 7 | N0GS000000000132800007 |
| GS | 1328 | 8 | |
| GS | 1328 | 6 | |
| GS | 1328 | 10 | N0GS000000000132800010 |
| GS | 1328 | 11 | N0GS00000000132800011 |
| GS | 1328 | 12 | _ |
| GS | 1328 | 13 | |
| GS | 1328 | 14 | |
| GS | 1328 | 15 | |
| GS | 1328 | 16 | |
| 68 | 1329 | 0 | |
| 65 | 1329 | 2 | NOGS000000000132900002 |
| GS | 1329 | 3 | |
| 65 | 1329 | 4 | _ |
| 65 | 1329 | υ. | N0GS00000000132900005 |
| 65 | 1329 | 6 | |
| GS | 1329 | 7 | N0GS000000000132900007 |
| GS | 1329 | 80 | 8 N0GS00000000132900008 |
| | \$ 5 5 5 5 5 5 5 5 5 5 5 5 5 5 5 5 5 5 5 | | 1308 1308 1308 1308 1308 1308 1308 1308 |

KWAZULU-NATAI KWAZULU-NATAI

KwaZulu-Natal

| 3 | FARM NUMBER | RICI FARM NUMBER PORTION NUMBER | LPI CODE | PROVINCE | REGISTRATION DISTRICT | FARM NUMBER | PORTION NUMBER | |
|---|-------------|---------------------------------|-------------------------------------|----------------|-----------------------|-------------|----------------|-------------------|
| | 1160 | | NUGSUUUUUUUUTTBUUUT/ | KWAZULU-NATAL | 89 | 1329 | 9 6 | |
| | 1150 | | NOGSCOOOCOCOCOTS NOGSCOOOCOCOTTS | KWAZULU-INATAL | 85 | 1529 | 113 | NOGS0000000001323 |
| | 1160 | 200 | NGSOOODOOT16000019 | KWAZULI-NATAL | 59 | 1329 | 13 | |
| | 1160 | | NGSCOODOOO116000022 | KWAZIIII-NATAI | SE | 1329 | 14 | |
| | 1160 | | N0GS00000000116000025 | KWAZUI U-NATAI | 99 | 1331 | 0 | NOGS00000000133 |
| | 1160 | | N0GS0000000116000026 | KWAZULU-NATAL | SB | 1331 | - | N0GS00000000133 |
| | 1165 | | N0GS00000000116500000 | KWAZULU-NATAL | GS | 1331 | 2 | N0GS00000000133 |
| | 1165 | 1 | N0GS00000000116500001 | KWAZULU-NATAL | gs | 1331 | 3 | N0GS00000000133 |
| | 1165 | 2 | N0GS00000000116500002 | KWAZULU-NATAL | S9 | 1331 | 4 | N0GS00000000133 |
| | 1165 | 8 | N0GS00000000116500003 | KWAZULU-NATAL | GS | 1331 | 5 | N0GS00000000133 |
| | 1165 | S | N0GS00000000116500005 | KWAZULU-NATAL | gs | 1331 | 9 | |
| | 1165 | 7 | N0GS00000000116500007 | KWAZULU-NATAL | gs | 1331 | 6 | N0GS00000000133 |
| | 1165 | 8 | N0GS00000000116500008 | KWAZULU-NATAL | gs | 1331 | 10 | |
| | 1169 | 1 | N0GS00000000116900001 | KWAZULU-NATAL | gs | 1331 | 11 | N0GS00000000133 |
| | 1169 | 2 | N0GS00000000116900002 | KWAZULU-NATAL | gs | 1331 | 12 | N0GS00000000133 |
| | 1169 | 3 | N0GS00000000116900003 | KWAZULU-NATAL | GS | 1331 | 13 | |
| | 1169 | 4 | N0GS00000000116900004 | KWAZULU-NATAL | GS | 1331 | 14 | N0GS00000000133 |
| | 1169 | 5 | N0GS00000000116900005 | KWAZULU-NATAL | 95 | 1331 | 15 | N0GS00000000133 |
| | 1169 | 9 | N0GS00000000116900006 | KWAZULU-NATAL | 59 | 1331 | 16 | N0GS00000000133 |
| | 1169 | 7 | N0GS00000000116900007 | KWAZULU-NATAL | 95 | 1331 | 17 | N0GS00000000133 |
| | 1169 | 8 | N0GS00000000116900008 | KWAZULU-NATAL | 89 | 1331 | 18 | N0GS00000000133 |
| | 1169 | 6 | N0GS00000000116900009 | KWAZULU-NATAL | 99 | 1331 | 19 | N0GS00000000133 |
| | 1169 | 10 | N0GS00000000116900010 | KWAZULU-NATAL | 95 | 1331 | 20 | N0GS00000000133 |
| | 1169 | 11 | N0GS00000000116900011 | KWAZULU-NATAL | 95 | 1331 | 21 | N0GS00000000133 |
| | 1169 | 13 | N0GS00000000116900013 | KWAZULU-NATAL | 59 | 1331 | 23 | N0GS00000000133 |
| | 1169 | 14 | N0GS00000000116900014 | KWAZULU-NATAL | 59 | 1331 | 24 | N0GS00000000133 |
| | 1169 | 15 | N0GS00000000116900015 | KWAZULU-NATAL | 89 | 1331 | 25 | NOGS000000000133 |
| | 1177 | 0 | N0GS00000000117700000 | KWAZULU-NATAL | 89 | 1331 | 26 | N0GS000000000133 |
| | 1177 | . 2 | N0GS00000000117700002 | KWAZULU-NATAL | 89 | 1331 | 27 | NOGS000000000133 |
| | 1177 | 3 | N0GS00000000117700003 | KWAZULU-NATAL | SD | 1331 | 28 | N0GS00000000133 |
| | 1177 | 4 | N0GS00000000117700004 | KWAZULU-NATAL | 95 | 1331 | 29 | N0GS00000000133 |
| | 1177 | | N0GS00000000117700005 | KWAZULU-NATAL | GS GS | 1331 | 30 | N0GS00000000133 |
| | 1177 | 10 | N0GS00000000117700010 | KWAZULU-NATAL | GS | 1331 | 31 | N0GS00000000133 |
| | 1177 | , 11 | N0GS00000000117700011 | KWAZULU-NATAL | GS | 1331 | 32 | N0GS00000000133 |
| | 1187 | 0 | N0GS00000000118700000 | KWAZULU-NATAL | GS. | 1331 | 33 | N0GS00000000133 |
| | 1187 | , 2 | N0GS00000000118700002 | KWAZULU-NATAL | GS | 1331 | 34 | N0GS00000000133 |
| | 1187 | 3 | N0GS00000000118700003 | KWAZULU-NATAL | 89 | 1331 | 35 | N0GS00000000133 |
| | 1187 | 4 | N0GS00000000118700004 | KWAZULU-NATAL | 89 | 1331 | 36 | |
| | 1187 | | N0GS00000000118700005 | KWAZULU-NATAL | GS | 1331 | 37 | |
| | 1187 | 9 | N0GS0000000118700006 | KWAZULU-NATAL | GS | 1331 | 38 | |
| | 1187 | 7 | N0GS0000000118700007 | KWAZULU-NATAL | GS | 1331 | 39 | |
| | 1187 | 80 | N0GS0000000118700008 | KWAZULU-NATAL | 65 | 1331 | 40 | N0GS000000000133 |
| | 1187 | | N0GS0000000118700009 | KWAZULU-NATAL | 65 | 1331 | 42 | N0GS000000000133 |
| | 1187 | 10 | N0GS0000000118700010 | KWAZULU-NATAL | 65 | 1331 | 43 | N0GS000000000133 |
| | 1187 | | N0GS00000000118700012 | KWAZULU-NATAL | 65 | 1331 | 44 | |
| | 1187 | | N0GS0000000118700013 | KWAZULU-NATAL | 65 | 1331 | 45 | |
| | 1187 | | N0GS00000000118700014 | KWAZULU-NATAL | 65 | 1331 | 46 | |
| | 1187 | 15 | N0GS0000000118700015 | KWAZULU-NATAL | 65 | 1331 | 47 | |
| | 1187 | 16 | N0GS00000000118700016 | KWAZULU-NATAL | GS | 1331 | 48 | |
| | 1187 | 17 | N0GS0000000118700017 | KWAZULU-NATAL | GS | 1331 | 49 | NOGS00000000133 |
| | 1188 | 4 | N0GS0000000118800004 | KWAZULU-NATAL | 65 | 1331 | 50 | |
| | 1188 | 9 | N0GS00000000118800006 | KWAZULU-NATAL | 65 | 1331 | 51 | N0GS000000000133 |
| | 1188 | 7 | N0GS0000000118800007 | KWAZULU-NATAL | GS | 1331 | 52 | N0GS000000000133 |
| | 1188 | 8 | N0GS00000000118800008 | KWAZULU-NATAL | es | 1331 | 54 | N0GS000000000133 |

KWAZULU-NATAL
KWAZULU-NATAL
KWAZULU-NATAL
KWAZULU-NATAL
KWAZULU-NATAL
KWAZULU-NATAL
KWAZULU-NATAL

KWAZULU-NATAI

KwaZulu-Natal

| PROVINCE | REGISTRATION DISTRICT | | PORTION NUMBER | LPI CODE |
|---------------------|-----------------------|------|----------------|------------------------|
| KWAZULU-NATAL | FS | 1933 | 4 | |
| KWAZULU-NATAL | FS | 1933 | 5 | |
| KWAZULU-NATAL | FS | 2079 | 0 | N0FS00000000207900000 |
| KWAZULU-NATAL | FS | 2079 | 2 | 2.0 |
| KWAZULU-NATAL | FS | 2079 | 3 | NOFS000000000207900003 |
| KWAZULU-NATAL | FS | 2101 | 0 | NOFS00000000210100000 |
| KWAZULU-NATAL | FS | 2101 | 1 | N0FS00000000210100001 |
| KWAZULU-NATAL | FS | 2101 | 2 | N0FS00000000210100002 |
| KWAZULU-NATAL | FS | 2101 | 3 | |
| KWAZULU-NATAL | FS | 2101 | 4 | N0FS00000000210100004 |
| KWAZULU-NATAL | FS | 2101 | 5 | NOFS000000002101000005 |
| KWAZULU-NATAL | FS | 2101 | 9 | |
| KWAZULU-NATAL | FS | 2101 | 7 | NOFS00000000210100007 |
| KWAZULU-NATAL | FS | 2101 | 8 | NOFS00000000210100008 |
| KWAZULU-NATAL | FS | 2101 | 6 | NOFS00000000210100009 |
| KWAZULU-NATAL | FS | 2101 | 10 | NOFS00000000210100010 |
| KWAZULU-NATAL | FS | 2101 | 11 | _ |
| KWAZULU-NATAL | ES | 2101 | 12 | _ |
| KWAZUIII-NATAI | FS | 2101 | 13 | _ |
| KWAZUII-NATAI | FS | 2101 | 14 | |
| KWAZULU-NATAL | FS | 2101 | 15 | |
| KWAZULU-NATAL | FS | 2101 | 16 | |
| KWAZULU-NATAL | ES | 2101 | 17 | |
| KWAZULU-NATAL | FS | 2101 | 18 | - |
| KWAZULU-NATAL | FS | 2101 | 19 | |
| KWAZULU-NATAL | FS | 2101 | 20 | |
| KWAZULU-NATAL | FS | 2101 | 21 | _ |
| KWAZULU-NATAL | FS | 2101 | 25 | N0FS00000000210100025 |
| KWAZULU-NATAL | FS | 2101 | 26 | NOFS00000000210100026 |
| KWAZULU-NATAL | FS | 2101 | 27 | N0FS00000000210100027 |
| KWAZULU-NATAL | FS | 2101 | 28 | NOFS00000000210100028 |
| KWAZULU-NATAL | FS | 2101 | 29 | NOFS00000000210100029 |
| KWAZULU-NATAL | FS | 2101 | 30 | NOFS000000000210100030 |
| KWAZULU-NATAL | FS | 2101 | 31 | |
| KWAZULU-NATAL | FS | 2101 | 32 | N0FS00000000210100032 |
| KWAZULU-NATAL | FS | 2101 | 33 | |
| KWAZULU-NATAL | FS | 2101 | 34 | |
| KWAZULU-NATAL | FS | 2101 | 35 | - 1 |
| KWAZULU-NATAL | FS | 2129 | 0 | |
| KWAZULU-NATAL | FS | 2129 | 1 | _ |
| KWAZULU-NATAL | FS | 2129 | 2 | |
| KWAZULU-NATAL | FS | 2129 | 3 | |
| KWAZULU-NATAL | FS | 2143 | 2 | |
| KWAZULU-NATAL | FS | 2143 | 3 | _ |
| KWAZULU-NATAL | FS | 2143 | 4 | |
| KWAZULU-NATAL | FS | 2143 | 5 | |
| KWAZULU-NATAL | FS | 2143 | 9 | _ |
| KWAZULU-NATAL | FS | 2168 | T I | NOFS00000000216800001 |
| KWAZULU-NATAL | FS | 2168 | 2 | - 53 |
| KWAZULU-NATAL | 5 | 2168 | 3 | |
| KWAZULU-NATAL | Σ : | 2168 | 4 1 | NOF5000000000216800004 |
| KWAZULU-NATAL | 2 ! | 7158 | 1 | _ |
| KWAZULU-NATAL | £ :: | 2168 | 10 | - 5 |
| KWAZULU-NATAL | FS | 2168 | 11 | |
| IVIVIVI II II IVIVI | 2 | 2168 | 12 | NOFS00000000016800012 |

| | 8900131 | 8900132 | 8900133 | 8900136 | 8900138 | 8900139 | 8900140 | 0800000 | 0800001 | 0800002 | 0800003 | 0800004 | 0800005 | 9000080 | 0800007 | 8000080 | 6000080 | 0800010 | 0800011 | 0800012 | 0800013 | 0800014 | 0800015 | 0800016 | 0800017 | 0800018 | 0300000 | 0300001 | 0300002 | 0300003 | 0300004 | 0800000 | 0800003 | 0800004 | 000000 | 160000 | 1600001 | 1600002 | 1600007 | 1600008 | 1600009 | 1600012 | 1600013 | 1600014 | 1600015 | 1600017 | 1600019 | 1600022 | 1600023 | 1600025 | 1600029 | 1600030 | 1600033 |
|-----------------------------------|-----------------------|-----------------------|-----------------------|-----------------------|-----------------------|-----------------------|-----------------------|-----------------------|-----------------------|-----------------------|------------------------|------------------------|-----------------------|-----------------------|-----------------------|-----------------------|------------------------|-------------------------|-----------------------|-----------------------|-----------------------|------------------------|-----------------------|-----------------------|-----------------------|-----------------------|-----------------------|-----------------------|-----------------------|-----------------------|-----------------------|-----------------------|------------------------|-------------------------|-----------------------|---------------------|----------------------|----------------------|-----------------------|-----------------------|-----------------------|-----------------------|-----------------------|-----------------------|-----------------------|------------------------|-----------------------|-----------------------|-----------------------|-----------------------|-----------------------|-----------------------|--------------------------------|
| IPICODE | N0FS00000000138900131 | N0FS00000000138900132 | N0FS00000000138900133 | N0FS00000000138900136 | N0FS00000000138900138 | NOFS00000000138900139 | N0FS00000000138900140 | N0FS00000000140800000 | N0FS00000000140800001 | NOFS00000000140800002 | N0FS000000001.40800003 | NOFS000000001.40800004 | N0FS00000000140800005 | NOFS00000000140800006 | NOFS00000000140800007 | NOFS00000000140800008 | NOFS000000001.40800009 | NOFS000000001.4080001.0 | N0FS00000000140800011 | NOFS00000000140800012 | N0FS00000000140800013 | N0FS000000000140800014 | N0FS00000000140800015 | NOFS00000000140800016 | NOFS00000000140800017 | NOFS00000000140800018 | NOFS00000000190300000 | NOFS00000000190300001 | N0FS00000000190300002 | N0FS00000000190300003 | N0FS00000000190300004 | NOFS00000000190800000 | NOFS000000001.90800003 | NOF-S000000001190800004 | NOFSOUDDOOD 130800000 | NOES000000019080001 | Norsonoonoonasteonoo | NOFS0000000191600002 | NOFS00000000191600007 | NOFS00000000191600008 | NOFS00000000191600009 | N0FS00000000191600012 | NOFS00000000191600013 | NOFS00000000191600014 | NOFS00000000191600015 | N0FS000000000191600017 | NOFS00000000191600019 | N0FS00000000191600022 | NOFS00000000191600023 | NOFS00000000191600025 | NOFS00000000191600029 | NOFSOUDDOUDDISTEDUOSO | NOFS00000000191600033 |
| PORTION NUMBER | 131 | 132 | 133 | 136 | 138 | 139 | 140 | 0 | 1 | 2 | 3 | 4 | 5 | 9 | 7 | 8 | 6 | 10 | 11 | 12 | 13 | 14 | 15 | 16 | 17 | 18 | 0 | 1 | 2 | 3 | 4 | 0 | | 4 | 0 | - | 7 (| 7 8 | 7 | 8 | 6 | 12 | 13 | 14 | 15 | 17 | 19 | 22 | 23 | 25 | 29 | 30 | 33 |
| FARM NUMBER P | 1389 | 1389 | 1389 | 1389 | 1389 | 1389 | 1389 | 1408 | 1408 | 1408 | 1408 | 1408 | 1408 | 1408 | 1408 | 1408 | 1408 | 1408 | 1408 | 1408 | 1408 | 1408 | 1408 | 1408 | 1408 | 1408 | 1903 | 1903 | 1903 | 1903 | 1903 | 1908 | 1908 | 1908 | 1900 | 7010 | 1910 | 19161 | 1916 | 1916 | 1916 | 1916 | 1916 | 1916 | 1916 | 1916 | 1916 | 1916 | 1916 | 1916 | 1916 | 1916 | 1916 |
| REGISTRATION DISTRICT FARM NUMBER | FS | £ | £ | FS | FS | FS | FS | FS | FS | FS | FS | FS | FS | FS | FS | FS | FS | FS | FS | FS | FS | FS | SS. | FS | FS | 2 5 | 2 2 | 2 2 | 2 2 | 2 2 | FS | FS | FS | FS | ₹. | FS | 2 5 | S & |
| PROVINCE | IAL | KWAZULU-NATAL | KWAZULU-NATAL | KWAZULU-NATAL | KWAZULU-NATAL | KWAZULU-NATAL | KWAZULU-NATAL | KWAZULU-NATAL | KWAZULU-NATAL | KWAZULU-NATAL | KWAZULU-NATAL | KWAZULU-NATAL | KWAZULU-NATAL | KWAZULU-NATAL | KWAZULU-NATAL | KWAZULU-NATAL | KWAZULU-NATAL | KWAZULU-NATAL | KWAZULU-NATAL | KWAZULU-NATAL | KWAZULU-NATAL | KWAZULU-NATAL | KWAZULU-NATAL | KWAZULU-NATAL | KWAZULU-NATAL | MWAZULU-NATAL | VWAZOLO-IVATAL | MWAZULU-NATAL | KWAZULU-INATAL | KWAZULU-NATAL | KWAZULU-NATAL | KWAZULU-NATAL | KWAZULU-NATAL | KWAZULU-NATAL | KWAZULU-NATAL | KWAZULU-NATAL | KWAZULU-NATAL KWAZULU-NATAL |

က

| _ |
|-----------------------|
| α |
| |
| = |
| σ |
| _ |
| _ |
| - |
| |
| \supset |
| = |
| |
| \neg |
| |
| \sim |
| |
| $\boldsymbol{\omega}$ |
| ~ |
| 2 |
| _ |
| · |
| |
| |
| |

| LPI CODE | PROVINCE | REGISTRATION DISTRICT | FARM NUMBER | PORTION NUMBER | LPICODE |
|------------------------|---------------|-----------------------|-------------|----------------|------------------------|
| N0GS00000000118800009 | KWAZULU-NATAL | 65 | 1331 | 55 | N0GS00000000133100055 |
| N0GS00000000119400002 | KWAZULU-NATAL | GS | 1331 | 56 | NOGS00000000133100056 |
| N0GS00000000119400003 | KWAZULU-NATAL | 65 | 1331 | 57 | N0GS00000000133100057 |
| N0GS00000000119400004 | KWAZULU-NATAL | 65 | 1331 | 58 | N0GS00000000133100058 |
| N0GS00000000119400005 | KWAZULU-NATAL | 65 | 1331 | 59 | N0GS00000000133100059 |
| N0GS00000000119400006 | KWAZULU-NATAL | 65 | 1331 | 09 | NOGS00000000133100060 |
| N0GS00000000119400009 | KWAZULU-NATAL | GS | 1331 | 61 | NOGS000000000133100061 |
| N0GS00000000119400011 | KWAZULU-NATAL | GS | 1331 | 62 | |
| N0GS00000000119400016 | KWAZULU-NATAL | GS | 1331 | 63 | NOGS000000000133100063 |
| N0GS00000000119400017 | KWAZULU-NATAL | GS | 1331 | 64 | NOGS000000000133100064 |
| N0GS00000000119400018 | KWAZULU-NATAL | GS | 1331 | 9 | N0GS000000000133100065 |
| N0GS00000000119400020 | KWAZULU-NATAL | GS | 1331 | 99 | N0GS00000000133100066 |
| N0GS00000000119400021 | KWAZULU-NATAL | GS | 1331 | 29 | |
| N0GS00000000119400026 | KWAZULU-NATAL | GS | 1331 | 89 | N0GS000000000133100068 |
| N0GS00000000119400027 | KWAZULU-NATAL | GS | 1331 | 69 | _ |
| N0GS00000000119400028 | KWAZULU-NATAL | GS | 1331 | 70 | NOGS00000000133100070 |
| N0GS00000000119400033 | KWAZULU-NATAL | GS | 1331 | 7.1 | N0GS00000000133100071 |
| NOGS00000000119500001 | KWAZULU-NATAL | GS | 1331 | 72 | NOGS00000000133100072 |
| N0GS00000000119500002 | KWAZULU-NATAL | GS | 1331 | 73 | _ |
| NOGS0000000119500003 | KWAZUIU-NATAI | 65 | 1331 | 75 | |
| N0GS0000000119500004 | KWAZULU-NATAL | GS | 1331 | 9/ | |
| N0GS00000000119500005 | KWAZULU-NATAL | GS | 1331 | 77 | |
| N0GS00000000119500006 | KWAZULU-NATAL | GS | 1332 | 1 | N0GS00000000133200001 |
| N0GS000000000119500007 | KWAZULU-NATAL | 65 | 1332 | 4 | |
| N0GS00000000119500008 | KWAZULU-NATAL | 65 | 1332 | 9 | N0GS00000000133200006 |
| N0GS00000000119600001 | KWAZULU-NATAL | GS | 1332 | 7 | NOGS00000000133200007 |
| N0GS00000000119600002 | KWAZULU-NATAL | GS | 1368 | 0 | _ |
| N0GS00000000119600003 | KWAZULU-NATAL | 65 | 1368 | 1 | N0GS00000000136800001 |
| N0GS00000000119600005 | KWAZULU-NATAL | 65 | 1389 | 53 | N0GS00000000138900053 |
| N0GS00000000119600006 | KWAZULU-NATAL | 65 | 1390 | 0 | N0GS00000000139000000 |
| N0GS00000000119600007 | KWAZULU-NATAL | GS | 1390 | 1 | N0GS00000000139000001 |
| N0GS00000000121100001 | KWAZULU-NATAL | GS | 1390 | 2 | N0GS00000000139000002 |
| N0GS00000000121100002 | KWAZULU-NATAL | GS | 1390 | 3 | N0GS00000000139000003 |
| N0GS00000000121100003 | KWAZULU-NATAL | GS | 1390 | 4 | N0GS00000000139000004 |
| N0GS00000000121100004 | KWAZULU-NATAL | GS | 1391 | 0 | NOGS00000000139100000 |
| N0GS00000000121100005 | KWAZULU-NATAL | GS | 1391 | 1 | N0GS00000000139100001 |
| N0GS00000000121100006 | KWAZULU-NATAL | GS | 1391 | 2 | NOGS00000000139100002 |
| N0GS00000000121100007 | KWAZULU-NATAL | GS | 1391 | 3 | N0GS00000000139100003 |
| N0GS00000000121100008 | KWAZULU-NATAL | GS | 1391 | 4 | N0GS00000000139100004 |
| N0GS00000000121100009 | KWAZULU-NATAL | GS | 1391 | 5 | N0GS00000000139100005 |
| N0GS00000000121100010 | KWAZULU-NATAL | GS | 1410 | 0 | N0GS00000000141000000 |
| N0GS00000000121800000 | KWAZULU-NATAL | GS | 1410 | 2 | N0GS000000001410000002 |
| N0GS00000000121800002 | KWAZULU-NATAL | 65 | 1411 | 0 | |
| N0GS00000000121800003 | KWAZULU-NATAL | 65 | 1910 | 3 | N0GS000000001910000003 |
| N0GS00000000121800004 | KWAZULU-NATAL | 65 | 1910 | 7. | N0GS00000000191000005 |
| N0GS00000000122000001 | KWAZULU-NATAL | 65 | 1910 | 9 | NOGS00000000191000006 |
| N0GS00000000122000002 | KWAZULU-NATAL | GS | 1910 | 8 | NOGS000000001910000008 |
| N0GS00000000122000003 | KWAZULU-NATAL | 65 | 1910 | 6 | NOGS000000001910000009 |
| N0GS00000000122000004 | KWAZULU-NATAL | 65 | 1910 | 10 | NOGS00000000191000010 |
| N0GS00000000122200001 | KWAZULU-NATAL | 65 | 1910 | 11 | 1100001910000000011 |
| N0GS00000000122200002 | KWAZULU-NATAL | 65 | 1910 | 12 | N0GS000000000191000012 |
| N0GS00000000122200003 | KWAZULU-NATAL | GS | 1910 | 13 | N0GS00000000191000013 |
| N0GS00000000122200004 | KWAZULU-NATAL | GS | 1911 | 2 | NOGS00000000191100002 |
| N0GS00000000122200005 | KWAZULU-NATAL | 95 | 1911 | 3 | 50000119100000000350N |
| | | | | | COCCUTETOCOCOCOCO |

| LPI CODE | N0GS00000000118800009 | N0GS00000000119400002 | N0GS00000000119400003 | N0GS00000000119400004 | N0GS00000000119400005 | N0GS0000000119400006 | N0GS0000000119400009 | N0GS00000000119400011 | N0GS00000000119400016 | N0GS0000000119400017 | N0GS00000000119400018 | N0GS0000000119400020 | N0GS00000000119400021 | N0GS00000000119400026 | N0GS00000000119400027 | N0GS00000000119400028 | N0GS00000000119400033 | N0GS00000000119500001 | N0GS00000000119500002 | N0GS00000000119500003 | N0GS00000000119500004 | N0GS00000000119500005 | N0GS00000000119500006 | N0GS00000000119500007 | N0GS00000000119500008 | N0GS00000000119600001 | N0GS00000000119600002 | N0GS00000000119600003 | N0GS00000000119600005 | N0GS00000000119600006 | N0GS00000000119600007 | N0GS00000000121100001 | N0GS0000000121100002 | N0GS0000000121100003 | NUGSU000000121100004 | NUGSUUUUUUUTTI TUUUUS | N0GS00000000121100006 | N0GS0000000121100007 | NUGS00000001Z1100008 | NUGSUUUUUUU1Z11UUUU9 | NUGSSUUGOOOGISTIOOOTO | NOGSOCOTTETOOOOG | NUGSOUDOUDOUZI80000Z | NUGSUUUUUUUUIZI8UUU3 | N0GS00000000121800004 | N0GS0000000122000001 | N0GS0000000122000002 | N0GS0000000122000003 | 2 | N0GS00000000122200001 | N0GS00000000122200002 | N0GS00000000122200003 | N0GS0000000122200004 | N0GS00000000122200005 | N0GS00000000122200028 |
|-----------------------|-----------------------|-----------------------|-----------------------|-----------------------|-----------------------|----------------------|----------------------|-----------------------|-----------------------|----------------------|-----------------------|----------------------|-----------------------|-----------------------|-----------------------|-----------------------|-----------------------|-----------------------|-----------------------|-----------------------|-----------------------|-----------------------|-----------------------|-----------------------|-----------------------|-----------------------|-----------------------|-----------------------|-----------------------|-----------------------|-----------------------|-----------------------|----------------------|----------------------|----------------------|-----------------------|-----------------------|----------------------|----------------------|----------------------|-----------------------|------------------|----------------------|----------------------|-----------------------|----------------------|----------------------|----------------------|---------------|-----------------------|-----------------------|-----------------------|----------------------|-----------------------|-----------------------|
| PORTION NUMBER | 5 6 | - 71 | 3 N | | | | _ | | 16 N | | | 20 N | | 76 N | | 78 N | 33 N | | L | | 4 | | | | 8 | | 2 N | | 5 N | 9 P | 7 7 | | | | | | | | | | - | | | _ | _ | _ | 4 | _ | 4 \ | | | Ц | | | 78 N |
| FARM NUMBER | 1188 | 1194 | 1194 | 1194 | 1194 | 1194 | 1194 | 1194 | 1194 | 1194 | 1194 | 1194 | 1194 | 1194 | 1194 | 1194 | 1194 | 1195 | 1195 | 1195 | 1195 | 1195 | 1195 | 1195 | 1195 | 1196 | 1196 | 1196 | 1196 | 1196 | 1196 | 1211 | 1211 | 1211 | 1211 | 1771 | 1211 | 1211 | 1211 | 1211 | 1211 | 1210 | 1218 | 1218 | 1218 | 1220 | 1220 | 1220 | 1220 | 1222 | 1222 | 1222 | 1222 | 1222 | 1222 |
| REGISTRATION DISTRICT | GS | 65 | 65 | 65 | 65 | 65 | GS | GS | GS | GS | GS | GS | GS | GS | GS | GS | GS | GS | 99 | 99 | GS | 99 | 65 | 99 | 99 | 65 | 65 | 95 | 65 | 65 | GS | GS | GS | GS | 65 | GS CS | GS | GS | GS GS | 50 | 25 | cp cp | 65 | 65 | 65 | GS | 65 | es es | 65 | GS | GS. | 65 | 65 | 95 | GS |
| PROVINCE | KWAZULU-NATAL | KWAZULU-NATAL | KWAZULU-NATAL | KWAZULU-NATAL | KWAZULU-NATAL | KWAZULU-NATAL | KWAZULU-NATAL | KWAZULU-NATAL | KWAZULU-NATAL | KWAZULU-NATAL | KWAZULU-NATAL | KWAZULU-NATAL | KWAZULU-NATAL | KWAZULU-NATAL | KWAZULU-NATAL | KWAZULU-NATAL | KWAZULU-NATAL | KWAZULU-NATAL | KWAZULU-NATAL | KWAZULU-NATAL | KWAZULU-NATAL | KWAZULU-NATAL | KWAZULU-NATAL | KWAZULU-NATAL | KWAZULU-NATAL | KWAZULU-NATAL | KWAZULU-NATAL | KWAZULU-NATAL | KWAZULU-NATAL | KWAZULU-NATAL | KWAZULU-NATAL | KWAZULU-NATAL | KWAZULU-NATAL | KWAZULU-NATAL | KWAZULU-NATAL | KWAZULU-NATAL | KWAZULU-NATAL | KWAZULU-NATAL | KWAZULU-NATAL | KWAZULU-NAIAL | KWAZULU-NATAL | NWAZULU-INATAL | KWAZULU-NAIAL | KWAZULU-NAIAL | KWAZULU-NATAL | KWAZULU-NATAL | KWAZULU-NATAL | KWAZULU-NATAL | KWAZULU-NATAL | KWAZULU-NATAL | KWAZULU-NATAL | KWAZULU-NATAL | KWAZULU-NATAL | KWAZULU-NATAL | KWAZULU-NATAL |

KWAZULU-NATAL KWAZULU-NATAL

| 4 DISTRICT | N DISTRICT FARM NUMBER PORTION NU | PORTION NUMBER | LPI CODE | PROVINCE | REGISTRATION DISTRICT | FARM NUMBER | PORTION NUMBER | LPI CODE |
|------------|-----------------------------------|----------------|-----------------------|---------------|-----------------------|-------------|----------------|-------------------------|
| | 1222 | | | KWAZULU-NATAL | GS | 18632 | 10 | N0GS00000001863200006 |
| | 1222 | 40 | | KWAZULU-NATAL | GS | 18632 | | N0GS00000001863200007 |
| | 1222 | | | KWAZULU-NATAL | 65 | 18632 | 8 | N0GS00000001863200008 |
| | 1222 | | N0GS00000000122200044 | KWAZULU-NATAL | 95 | 18632 | 6 | N0GS00000001863200009 |
| | 1222 | | N0GS00000000122200046 | KWAZULU-NATAL | 65 | 18632 | | N0GS00000001863200010 |
| | 1222 | | N0GS00000000122200047 | KWAZULU-NATAL | GS GS | 18632 | | N0GS00000001863200011 |
| | 1222 | 52 | N0GS00000000122200052 | KWAZULU-NATAL | GS | 18632 | 12 | N0GS00000001863200012 |
| | 1222 | | N0GS00000000122200053 | KWAZULU-NATAL | GS | 18632 | | N0GS00000001863200013 |
| | 1222 | | N0GS00000000122200054 | KWAZULU-NATAL | GS | 18632 | | N0GS00000001863200014 |
| | 1222 | 55 | N0GS0000000122200055 | KWAZULU-NATAL | GS | 18632 | | N0GS00000001863200015 |
| | 1222 | | N0GS0000000122200058 | KWAZULU-NATAL | GS | 18632 | _ | N0GS00000001863200016 |
| | 1222 | | N0GS00000000122200060 | KWAZULU-NATAL | GS | 18632 | | N0GS00000001863200017 |
| | 1222 | | N0GS00000000122200088 | KWAZULU-NATAL | GS | 18650 | 0 | N0GS00000001865000000 |
| | 1222 | | N0GS00000000122200089 | KWAZULU-NATAL | GS | 18678 | 0 | N0GS00000001867800000 |
| | 1222 | | N0GS00000000122200098 | KWAZULU-NATAL | GT | 1121 | 0 | N0GT00000000112100000 |
| | 1222 | | N0GS00000000122200099 | KWAZULU-NATAL | GT | 1121 | 1 | N0GT00000000112100001 |
| | 1222 | 100 | N0GS00000000122200100 | KWAZULU-NATAL | GT | 1121 | 2 | N0GT00000000112100002 |
| | 1222 | | N0GS00000000122200101 | KWAZULU-NATAL | GT | 1311 | 0 | NOGT00000000131100000 |
| | 1222 | 102 | NOGS00000000122200102 | KWAZULU-NATAL | GT | 1386 | 0 | NOGT00000000138600000 |
| | 1222 | 103 | NOGS00000000122200103 | KWAZULU-NATAL | GT | 1386 | 2 | NOGT00000000138600002 |
| | 1222 | | NOGS00000000122200104 | KWAZULU-NATAL | GT GT | 2023 | 0 | NOGT000000000202300000 |
| | 1222 | 105 | NOGS00000000122200105 | KWAZULU-NATAL | GT | 2023 | 2 | NOGT000000000202300002 |
| | 1222 | | NOGS00000000122200106 | KWAZULU-NATAL | HS | 8643 | | N0HS000000000864300000 |
| | 1222 | 146 | N0GS00000000122200146 | KWAZULU-NATAL | HS | 9202 | 0 | NOHS0000000009202000000 |
| | 1222 | 147 | NOGS00000000122200147 | KWAZULU-NATAL | HS | 9400 | 0 | NOHS0000000009400000000 |
| | 1222 | | NOGS00000000122200148 | KWAZULU-NATAL | HS | 9401 | 1 | NOHS000000000940100001 |
| | 1222 | 164 | N0GS00000000122200164 | KWAZULU-NATAL | HS | 9401 | 2 | N0HS000000000940100002 |
| | 1222 | | N0GS00000000122200165 | KWAZULU-NATAL | HS | 9758 | 0 | N0HS000000000975800000 |
| | 1222 | | N0GS0000000122200166 | KWAZULU-NATAL | HS | 11288 | 0 | NOHS00000001128800000 |
| | 1222 | | N0GS0000000122200167 | KWAZULU-NATAL | HS | 11290 | 0 | N0HS00000001129000000 |
| | 1222 | 168 | N0GS0000000122200168 | KWAZULU-NATAL | HS | 14590 | 0 | NOHS00000001459000000 |
| | 1222 | | N0GS00000000122200176 | KWAZULU-NATAL | HS | 14898 | | NOHS00000001489800000 |
| | 1222 | | N0GS0000000122200182 | KWAZULU-NATAL | GS | 12117 | | N0GS0000001211700003 |
| | 1222 | | N0GS00000000122200186 | KWAZULU-NATAL | GS | 12117 | | N0GS00000001211700004 |
| | 1222 | | NUGS00000000122200234 | KWAZULU-NATAL | SB | 1211/ | | NUGSU000001Z11700005 |
| | 1222 | 245 | N0GS0000000122200245 | KWAZULU-NATAL | S.S. | /1171 | ١٩ | NUGSOUGOOOTZTI /UQQOE |
| | 1222 | | N0GS0000000122200249 | KWAZULU-NATAL | GS | 1211/ | | N0GS0000001211/0000/ |
| | 1222 | 250 | NUGSOUGOOOOOTZZZUUZSU | KWAZULU-NATAL | 55 | 1211/ | 11 9 | NOGS0000001211/00009 |
| | 1222 | | NOGSOOOOOOTZZZZOOZJ | KWAZULU-NATAL | 55 | 12117 | | NOGS0000001211700012 |
| | 1222 | | N0GS00000000122200257 | KWAZULU-NATAL | GS | 12117 | | NOGS00000001211700013 |
| | 1222 | 258 | N0GS00000000122200258 | KWAZULU-NATAL | GS | 12117 | 14 | N0GS00000001211700014 |
| | 1222 | 267 | N0GS00000000122200267 | KWAZULU-NATAL | 65 | 12117 | 15 | N0GS00000001211700015 |
| | 1222 | 306 | N0GS00000000122200306 | KWAZULU-NATAL | 95 | 12117 | | N0GS00000001211700016 |
| | 1222 | 317 | N0GS00000000122200317 | KWAZULU-NATAL | 65 | 12117 | 17 | N0GS00000001211700017 |
| | 1222 | | NOGS00000000122200334 | KWAZULU-NATAL | GS | 12117 | | NOGS00000001211700018 |
| | 1222 | 335 | NOGS00000000122200335 | KWAZULU-NATAL | 65 | 12117 | 19 | N0GS00000001211700019 |
| | 1222 | 355 | NOGS00000000122200355 | KWAZULU-NATAL | GS GS | 12117 | 20 | N0GS00000001211700020 |
| | 1222 | 370 | N0GS00000000122200370 | KWAZULU-NATAL | GS | 12117 | | N0GS00000001211700021 |
| | 1222 | 371 | NOGS00000000122200371 | KWAZULU-NATAL | 65 | 12117 | 22 | N0GS00000001211700022 |
| | 1222 | | N0GS00000000122200405 | KWAZULU-NATAL | 65 | 12117 | 23 | N0GS00000001211700023 |
| | 1222 | 412 | N0GS0000000122200412 | KWAZULU-NATAL | 65 | 12117 | 24 | N0GS00000001211700024 |
| | 1227 | | NOGS0000000122700000 | KWAZULU-NATAL | GS | 12120 | | NOGS0000001212000000 |
| | 1227 | | N0GS0000000122700004 | KWAZULU-NATAL | GS | 12121 | 0 | NOGS00000001212100000 |
| | 1227 | 7 12 | N0GS00000000122700012 | KWAZULU-NATAL | es | 12121 | T | N0GS00000001212100001 |

| | PROVINCE | REGISTRATION DISTRICT | FARM NUMBER PORTIC | PORTION NUMBER | LPI CODE |
|-------|---------------|-----------------------|----------------------|----------------|--------------------------|
| 00034 | KWAZULU-NATAL | 65 | 129 | | N0GS00000001212900000 |
| 00037 | KWAZULU-NATAL | GS | 12153 | 0000S50N 0 | N0GS00000001215300000 |
| 0047 | KWAZULU-NATAL | 65 | 12158 | 0 N0GS0000 | NOGS00000001215800000 |
| 00048 | KWAZULU-NATAL | 99 | 12164 | 0 N0GS0000 | N0GS00000001216400000 |
| 00055 | KWAZULU-NATAL | 89 | 12164 | 1 N0GS0000 | N0GS00000001216400001 |
| 09000 | KWAZULU-NATAL | 89 | 12164 | 2 N0GS0000 | N0GS00000001216400002 |
| 29000 | KWAZULU-NATAL | GS | 12164 | 3 N0GS0000 | N0GS00000001216400003 |
| 89000 | KWAZULU-NATAL | GS | 12164 | | N0GS00000001216400004 |
| 00071 | KWAZULU-NATAL | GS | 12164 | 5 N0GS0000 | N0GS00000001216400005 |
| 00074 | KWAZULU-NATAL | SS | 12164 | 0000SD0N 9 | N0GS00000001216400006 |
| 96000 | KWAZULU-NATAL | GS | 12164 | 7 N0GS0000 | N0GS00000001216400007 |
| 26000 | KWAZULU-NATAL | gs | 12164 | 8 NOGS0000 | N0GS00000001216400008 |
| 00115 | KWAZULU-NATAL | GS | 12164 | 0000SD0N 6 | N0GS00000001216400009 |
| 00117 | KWAZULU-NATAL | gs | 12309 | 0 NOGS0000 | N0GS00000001230900000 |
| 00119 | KWAZULU-NATAL | gs | 12390 | 0 NOGS0000 | N0GS00000001239000000 |
| 00120 | KWAZULU-NATAL | SB | 12391 | 0 NOGS000 | NOGS0000001239100000 |
| 00123 | KWAZULU-NATAL | SB | 12392 | _ | NOGS00000001239200000 |
| 00137 | KWAZULU-NATAL | es GS | 12393 | | N0GS00000001239300000 |
| 00138 | KWAZULU-NATAL | SS | 12395 | 1 NOGSOOO | NOGS00000001239500001 |
| 00139 | KWAZULU-NATAL | 89 | 12395 | 2 NOGS0000 | NOGS00000001239500002 |
| 00144 | KWAZULU-NATAL | 85 | 12395 | 3 NOGS0000 | NOGS00000001239500003 |
| 00148 | KWAZULU-NATAL | 89 | 12395 | 4 N0GS0000 | N0GS00000001239500004 |
| 00149 | KWAZULU-NATAL | GS. | 12395 | 5 NOGS0000 | NOGS00000001239500005 |
| 00150 | KWAZULU-NATAL | 98 | 12395 | | N0GS00000001239500006 |
| 00153 | KWAZULU-NATAL | 65 | 12395 | 7 N0GS0000 | NOGS00000001239500007 |
| 00154 | KWAZULU-NATAL | GS | 12431 | 0000S90N 0 | N0GS00000001243100000 |
| 00155 | KWAZULU-NATAL | 65 | 12432 | 0000S50N 0 | N0GS00000001243200000 |
| 00160 | KWAZULU-NATAL | 89 | 12433 | 0000S50N 0 | N0GS00000001243300000 |
| 00161 | KWAZULU-NATAL | 95 | 12434 | 0000S50N 0 | N0GS00000001243400000 |
| 00162 | KWAZULU-NATAL | 68 | 12550 | 0 N0GS0000 | N0GS00000001255000000 |
| 80000 | KWAZULU-NATAL | es es | 12566 | OOOOSOON O | NOGS00000001256600000 |
| 00011 | KWAZULU-NATAL | CS GS | 12567 | 0000S50N 0 | N0GS00000001256700000 |
| 00012 | KWAZULU-NATAL | GS | 12574 | 0 NOGS0000 | N0GS00000001257400000 |
| 00001 | KWAZULU-NATAL | GS | 12575 | 0 NOGS000 | N0GS00000001257500000 |
| 00002 | KWAZULU-NATAL | GS | 12576 | 0000SD0N 0 | N0GS00000001257600000 |
| 00004 | KWAZULU-NATAL | GS | 12596 | 3 NOGS0000 | NOGS00000001259600003 |
| 0000 | KWAZULU-NATAL | GS | 12596 | 0.0 | N0GS00000001259600004 |
| 20000 | KWAZULU-NATAL | GS | 12596 | 5 NOGS000 | N0GS00000001259600005 |
| 80000 | KWAZULU-NATAL | GS | 12596 | 9 NOGS0000 | N0GS00000001259600009 |
| 00013 | KWAZULU-NATAL | GS | 12596 | _ | N0GS00000001259600010 |
| 00014 | KWAZULU-NATAL | GS | 12596 | 11 N0GS0000 | N0GS00000001259600011 |
| 00017 | KWAZULU-NATAL | GS | 12596 | _ | N0GS00000001259600012 |
| 00018 | KWAZULU-NATAL | 65 | 12596 | | N0GS00000001259600013 |
| 00000 | KWAZULU-NATAL | 65 | 12596 | | N0GS00000001259600014 |
| 00001 | KWAZULU-NATAL | GS | 12596 | 15 N0GS0000 | NOGS00000001259600015 |
| 0000 | KWAZULU-NATAL | GS | 12596 | 22 N0GS0000 | N0GS00000001259600022 |
| 00003 | KWAZULU-NATAL | 89 | 12596 | 23 N0GS0000 | N0GS00000001259600023 |
| 0004 | KWAZULU-NATAL | GS. | 12596 | 24 N0GS0000 | NOGS00000001259600024 |
| 20000 | KWAZULU-NATAL | GS | 12596 | 25 N0GS0000 | N0GS00000001259600025 |
| 90000 | KWAZULU-NATAL | 65 | 12596 | 26 N0GS0000 | N0GS00000001259600026 |
| 20000 | KWAZULU-NATAL | GS | 12596 | 27 N0GS0000 | N0GS00000001259600027 |
| 00012 | KWAZULU-NATAL | 65 | 12596 | 28 N0GS0000 | N0GS00000001259600028 |
| 00013 | KWAZULU-NATAL | 65 | 12596 | | N0GS00000001259600029 |
| 00014 | KWAZULU-NATAL | 68 | 12596 | 30 NOGS0000 | NOGS00000001259600030 |
| 00015 | KWAZULU-NATAL | es es | 12596 | 31 NOGS0000 | 31 N0GS00000001259600031 |
| | | | | | |

| 65 1227 34 NOGSDOR 65 1227 37 NOGSDOR 65 1227 48 NOGSDOR 65 1227 40 NOGSDOR 65 1227 40 NOGSDOR 65 1227 40 NOGSDOR 65 1227 40 NOGSDOR 65 1227 12 NOGSDOR 65 | PROVINCE | REGISTRATION DISTRICT | FARM NUMBER | PORTION NUMBER | 300 |
|---|---------------|-----------------------|-------------|----------------|---|
| 65 1227 37 65 1227 47 65 1227 48 65 1227 48 65 1227 48 65 1227 66 65 1227 67 65 1227 68 65 1227 68 65 1227 71 65 1227 97 65 1227 11 65 1227 123 65 1227 14 65 1227 14 65 1227 14 65 1227 14 65 1227 14 65 1227 14 65 1227 14 65 1227 14 65 1227 14 65 1227 14 65 1227 15 65 1227 12 < | IAL | | 1227 | 34 | N0GS00000000122700034 |
| 65 1227 48 65 1227 48 65 1227 55 65 1227 55 65 1227 56 65 1227 60 65 1227 60 65 1227 71 65 1227 71 65 1227 115 65 1227 119 65 1227 119 65 1227 119 65 1227 124 65 1227 139 65 1227 139 65 1227 149 65 1227 149 65 1227 149 65 1227 149 65 1227 149 65 1227 149 65 1227 150 65 1227 122 65 122 122 | KWAZULU-NATAL | GS | 1227 | 37 | N0GS00000000122700037 |
| 65 1227 48 65 1227 55 65 1227 60 65 1227 60 65 1227 60 65 1227 61 65 1227 74 65 1227 74 65 1227 71 65 1227 11 65 1227 11 65 1227 13 65 1227 13 65 1227 13 65 1227 13 65 1227 13 65 1227 13 65 1227 14 65 1227 14 65 1227 14 65 1227 14 65 1227 15 65 1227 15 65 1227 15 65 1227 15 <t< td=""><td>KWAZULU-NATAL</td><td>GS</td><td>1227</td><td>47</td><td>N0GS000000000122700047</td></t<> | KWAZULU-NATAL | GS | 1227 | 47 | N0GS000000000122700047 |
| 65 1227 55 65 1227 60 65 1227 67 65 1227 67 65 1227 74 65 1227 74 65 1227 96 65 1227 96 65 1227 115 65 1227 115 65 1227 113 65 1227 113 65 1227 113 65 1227 13 65 1227 13 65 1227 13 65 1227 148 65 1227 149 65 1227 149 65 1227 149 65 1227 149 65 1227 140 65 1227 140 65 1227 140 65 1227 140 < | KWAZULU-NATAL | GS | 1227 | 48 | N0GS000000000122700048 |
| 65 1227 60 65 1227 67 65 1227 68 65 1227 71 65 1227 71 65 1227 71 65 1227 71 65 1227 115 65 1227 113 65 1227 134 65 1227 134 65 1227 134 65 1227 134 65 1227 148 65 1227 148 65 1227 148 65 1227 148 65 1227 148 65 1227 148 65 1227 148 65 1227 150 65 1227 150 65 1227 152 65 1227 152 65 1227 152 | KWAZULU-NATAL | GS | 1227 | 52 | N0GS00000000122700055 |
| 65 1227 67 65 1227 68 65 1227 71 65 1227 74 65 1227 74 65 1227 71 65 1227 115 65 1227 119 65 1227 119 65 1227 13 65 1227 13 65 1227 13 65 1227 13 65 1227 149 65 1227 149 65 1227 150 65 1227 150 65 1227 150 65 1227 151 65 1227 150 65 1227 150 65 1227 150 65 1227 150 65 1227 150 65 1227 150 | VATAL | GS | 1227 | 09 | N0GS00000000122700060 |
| 65 1227 68 65 1227 71 65 1227 74 65 1227 74 65 1227 96 65 1227 115 65 1227 110 65 1227 113 65 1227 113 65 1227 134 65 1227 134 65 1227 149 65 1227 149 65 1227 149 65 1227 149 65 1227 149 65 1227 152 65 1227 152 65 1227 152 65 1227 152 65 1227 152 65 1227 152 65 1227 152 65 1227 152 65 1227 152 | KWAZULU-NATAL | GS | 1227 | 29 | N0GS00000000122700067 |
| GS 1227 71 GS 1227 74 GS 1227 96 GS 1227 97 GS 1227 91 GS 1227 111 GS 1227 113 GS 1227 113 GS 1227 134 GS 1227 134 GS 1227 144 GS 1227 149 GS 1227 149 GS 1227 149 GS 1227 149 GS 1227 150 GS 1227 150 GS 1227 150 GS 1227 150 GS 1227 160 GS 1227 161 GS 1227 162 GS 1227 162 GS 1227 162 GS 1306 2 | KWAZULU-NATAL | GS | 1227 | 89 | N0GS000000000122700068 |
| GS 1227 74 GS 1227 96 GS 1227 91 GS 1227 115 GS 1227 119 GS 1227 119 GS 1227 134 GS 1227 134 GS 1227 134 GS 1227 148 GS 1227 150 GS 1226 122 GS 1226 122 <td>KWAZULU-NATAL</td> <td>GS</td> <td>1227</td> <td>71</td> <td>N0GS00000000122700071</td> | KWAZULU-NATAL | GS | 1227 | 71 | N0GS00000000122700071 |
| 65 1227 96 65 1227 11 65 1227 115 65 1227 110 65 1227 110 65 1227 113 65 1227 131 65 1227 131 65 1227 138 65 1227 149 65 1227 149 65 1227 149 65 1227 150 65 1227 151 65 1227 151 65 1227 152 65 1227 153 65 1227 153 65 1227 150 65 1227 152 65 1227 153 65 1326 152 60 132 152 62 1326 152 62 1326 13 <td>KWAZULU-NATAL</td> <td>GS</td> <td>1227</td> <td>74</td> <td>N0GS00000000122700074</td> | KWAZULU-NATAL | GS | 1227 | 74 | N0GS00000000122700074 |
| GS 1227 19 NGS00000000122 GS 1227 115 NGS0000000122 GS 1227 119 NGS0000000122 GS 1227 119 NGS0000000122 GS 1227 120 NGS0000000122 GS 1227 123 NGS0000000122 GS 1227 139 NGS0000000122 GS 1227 139 NGS0000000122 GS 1227 139 NGS0000000122 GS 1227 148 NGS0000000122 GS 1227 148 NGS0000000122 GS 1227 148 NGS0000000122 GS 1227 155 NGS0000000122 GS 1227 151 NGS0000000122 GS 1227 151 NGS00000000122 GS 1227 152 NGS00000000122 GS 13926 1 NGS00000000122 GS 1926 1 NGS00000000122 | KWAZULU-NATAL | GS | 1227 | 96 | N0GS00000000122700096 |
| GS 1227 115 NGS0000000120 GS 1227 119 NGS0000000120 GS 1227 119 NGS0000000120 GS 1227 120 NGS0000000120 GS 1227 123 NGS0000000120 GS 1227 123 NGS0000000120 GS 1227 131 NGS0000000120 GS 1227 138 NGS0000000122 GS 1227 144 NGS0000000122 GS 1227 148 NGS0000000122 GS 1227 148 NGS0000000122 GS 1227 148 NGS0000000122 GS 1227 150 NGS0000000122 GS 1227 151 NGS0000000122 GS 1227 151 NGS0000000129 GS 1227 151 NGS00000000129 GS 1926 152 NGS00000000129 GS 1926 13 NGS00000000129 | KWAZULU-NATAL | GS | 1227 | 26 | N0GS00000000122700097 |
| GS 1227 117 NGGS0000000122 GS 1227 120 120 GS 1227 120 NGGS0000000122 GS 1227 120 NGGS0000000122 GS 1227 123 NGGS0000000122 GS 1227 138 NGGS0000000122 GS 1227 138 NGGS0000000122 GS 1227 138 NGGS0000000122 GS 1227 144 NGGS0000000122 GS 1227 149 NGGS0000000122 GS 1227 154 NGGS0000000122 GS 13926 1 NGGS0000000129 GS 1926 1 NGGS0000000129 GS 1926 1 NGGS0000000129 | JATAL | GS | 1227 | 115 | |
| GS 1227 119 NoGS0000000122 GS 1227 123 NGS0000000122 GS 1227 123 NGS0000000122 GS 1227 123 NGS0000000122 GS 1227 133 NGSS0000000122 GS 1227 134 NGSS0000000122 GS 1227 148 NGSS0000000122 GS 1227 155 NGSS0000000122 GS 1227 156 NGSS0000000122 GS 1227 151 NGSS0000000122 GS 1919 11 NGSS0000000122 GS 1926 12 NGSS0000000129 GS 1926 1 NGSS0000000129 GS 1926 1 NGSS00000000129 | JATAL | GS | 1227 | 117 | |
| GS 1227 120 NGGS0000000122 GS 1227 123 NGGS000000012 GS 1227 131 NGGS000000012 GS 1227 134 NGGS000000012 GS 1227 139 NGGS000000012 GS 1227 139 NGGS000000012 GS 1227 144 NGGS000000012 GS 1227 148 NGGS000000012 GS 1227 148 NGGS000000012 GS 1227 149 NGGS000000012 GS 1227 153 NGGS000000012 GS 1227 153 NGGS000000012 GS 1227 154 NGGS000000012 GS 1227 151 NGGS000000012 GS 1326 15 NGGS000000012 GS 1926 1 NGGS0000000129 GS 1926 1 NGGS0000000129 GS 1926 1 NGGS0000000129 | IATAI | GS | 1227 | 119 | N0GS000000000122700119 |
| GS 1227 123 GS 1227 138 GS 1227 134 GS 1227 134 GS 1227 148 GS 1227 148 GS 1227 148 GS 1227 148 GS 1227 150 GS 1306 2 GS 1919 8 GS 1926 1 GS 1934 1 GS 1934 1 GS 1934 1 < | IATAI | S.S. | 1227 | 120 | NOGS00000000122200120 |
| GS 1227 137 GS 1227 138 GS 1227 139 GS 1227 144 GS 1227 148 GS 1227 149 GS 1227 150 GS 1227 150 GS 1227 150 GS 1227 160 GS 1227 160 GS 1227 161 GS 139 1 GS 130 1 GS 1936 1 GS 1926 1 GS 1926 1 GS 1926 1 GS 1926 1 GS 1934 1 GS 1934 1 GS 1934 2 GS 1934 2 GS 1934 1 GS 1934 1 G | ATAI | S.S. | 1227 | 173 | NOGS00000000122700123 |
| 65 1227 138 65 1227 139 65 1227 144 65 1227 149 65 1227 149 65 1227 149 65 1227 150 65 1227 151 65 1227 152 65 1227 160 65 1227 160 65 1227 161 65 1227 161 65 1396 1 65 1996 1 65 1926 1 65 1926 1 65 1926 1 65 1926 1 65 1936 1 65 1934 1 65 1934 2 65 1934 2 65 1934 2 65 1934 1 < | IATAI | S | 1227 | 137 | NOGS00000000122700137 |
| GS 1227 139 GS 1227 144 GS 1227 148 GS 1227 148 GS 1227 148 GS 1227 153 GS 1227 154 GS 1227 153 GS 1227 156 GS 1227 160 GS 1227 160 GS 1227 161 GS 1309 8 GS 1319 11 GS 1936 7 GS 1926 7 GS 1926 13 GS 1926 13 GS 1926 13 GS 1934 1 | IATAI | 35 | 1227 | 138 | NOGS00000000122700138 |
| 65 1227 149 65 1227 148 65 1227 149 65 1227 150 65 1227 153 65 1227 154 65 1227 154 65 1227 160 65 1227 160 65 1227 160 65 1227 160 65 139 1 65 1936 1 65 1926 1 65 1926 1 65 1926 1 65 1926 1 65 1926 1 65 1936 1 65 1934 1 65 1934 2 65 1934 2 65 1934 2 65 1934 2 65 1934 2 65 | TVI VI | 55 | 1221 | 130 | NOC500000000122700138 |
| GS 1227 148 GS 1227 149 GS 1227 149 GS 1227 150 GS 1227 154 GS 1227 154 GS 1227 160 GS 1227 161 GS 1227 161 GS 1227 162 GS 1319 11 GS 1919 11 GS 1926 4 GS 1926 4 GS 1926 1 GS 1926 1 GS 1926 1 GS 1934 1 GS 1934 1 GS 1934 2 G | IATAI | SS | 1221 | VVI | NOGS0000000122700133 |
| GS 1227 124 GS 1227 149 GS 1227 153 GS 1227 154 GS 1227 154 GS 1227 160 GS 1227 161 GS 1227 161 GS 1327 161 GS 1327 161 GS 1319 11 GS 1976 1 GS 1934 1 GS 1934 1 GS 1934 2 GS 1934 2 GS 1934 1 GS 1934 1 GS | IATAI | 55 | 7001 | 148 | NOGS00000000122700144 |
| GS 1227 150 GS 1227 153 GS 1227 154 GS 1227 155 GS 1227 160 GS 1227 160 GS 1227 161 GS 1327 161 GS 1919 8 GS 1919 1 GS 1976 1 GS 1926 7 GS 1926 1 GS 1934 1 GS 1934 1 GS 1934 2 GS 1934 2 GS 1934 1 GS 1934 1 GS 1934 1 GS 1934 1 GS | ΔΤΔΙ | SS | 1227 | 149 | NOGS0000000012213 |
| GS 1227 153 GS 1227 153 GS 1227 160 GS 1227 160 GS 1227 160 GS 1227 161 GS 1919 11 GS 1919 11 GS 1926 1 GS 1936 1 GS 1936 1 GS 1934 1 GS 1934 2 GS 1934 2 GS 1934 2 GS 1934 1 GS 1934 1 GS 1934 1 GS | VIV | 55 | 1221 | 150 | NOGS00000000122700150 |
| GS 1227 154 GS 1227 154 GS 1227 160 GS 1227 161 GS 1227 161 GS 1227 161 GS 127 161 GS 1919 8 GS 1976 1 GS 1926 1 GS 1934 1 GS 1934 1 GS 1934 1 GS 1934 2 GS 1934 2 GS 1934 2 GS 1934 1 GS | ATA! | SS | 1227 | 153 | NGS50000000122700150 |
| GS 1227 155 GS 1227 160 GS 1227 161 GS 1227 161 GS 1919 11 GS 1919 11 GS 1976 1 GS 1976 1 GS 1976 7 GS 1976 7 GS 1976 7 GS 1976 13 GS 1976 13 GS 1976 14 GS 1976 13 GS 1936 14 GS 1934 1 GS 1934 2 GS 1934 2 GS 1934 5 GS 1934 1 GS | ATAI | 65 | 1227 | 154 | NOGS00000000122700154 |
| GS 1227 160 GS 1227 160 GS 1927 161 GS 1919 11 GS 1919 12 GS 1976 12 GS 1976 2 GS 1976 2 GS 1976 13 GS 1976 13 GS 1926 13 GS 1926 13 GS 1926 13 GS 1934 1 GS 1934 2 GS 1934 2 GS 1934 2 GS 1934 5 GS 1934 5 GS 1934 5 GS 1934 1 GS | ATAI | GS. | 1227 | 155 | |
| GS 1227 161 GS 1227 162 GS 1919 18 GS 1919 11 GS 1919 11 GS 1926 2 GS 1926 2 GS 1926 4 GS 1926 8 GS 1926 13 GS 1926 13 GS 1926 13 GS 1936 14 GS 1934 0 GS 1934 1 GS 1934 2 GS 1934 2 GS 1934 5 GS 1934 5 GS 1934 6 GS 1934 1 GS | ATAI | 65 | 1227 | 160 | |
| GS 1227 162 GS 1919 8 GS 1919 11 GS 1919 12 GS 1926 1 GS 1926 2 GS 1926 7 GS 1926 7 GS 1926 7 GS 1926 13 GS 1926 13 GS 1926 13 GS 1934 1 GS 1934 1 GS 1934 2 GS 1934 4 GS 1934 5 GS 1934 5 GS 1934 5 GS 1934 1 GS 1934 13 GS | ATAL | GS | 1227 | 161 | N0GS000000000122700161 |
| GS 1919 8 GS 1919 11 GS 1976 1 GS 1926 1 GS 1926 1 GS 1926 7 GS 1926 7 GS 1926 7 GS 1926 13 GS 1926 14 GS 1934 1 GS 1934 1 GS 1934 2 GS 1934 3 GS 1934 5 GS 1934 1 GS 1934 13 GS <td< td=""><td>ATAL</td><td>GS</td><td>1227</td><td>162</td><td>N0GS00000000122700162</td></td<> | ATAL | GS | 1227 | 162 | N0GS00000000122700162 |
| GS 1919 11 GS 1956 12 GS 1926 12 GS 1926 2 GS 1926 4 GS 1926 7 GS 1926 7 GS 1926 7 GS 1926 13 GS 1926 13 GS 1926 13 GS 1934 1 GS 1934 1 GS 1934 2 GS 1934 2 GS 1934 5 GS 1934 17 GS 1934 17 GS 1934 13 GS 1934 13 GS 1934 13 GS | ATAL | GS | 1919 | 8 | N0GS00000000191900008 |
| GS 1919 12 GS 1926 1 GS 1926 2 GS 1926 4 GS 1926 7 GS 1926 8 GS 1926 13 GS 1926 13 GS 1926 14 GS 1926 18 GS 1934 0 GS 1934 2 GS 1934 2 GS 1934 5 GS 1934 6 GS 1934 6 GS 1934 6 GS 1934 7 GS 1934 7 GS 1934 12 GS 1934 12 GS 1934 12 GS 1934 13 GS 1934 13 GS 1934 13 GS | ATAL | GS | 1919 | 11 | N0GS00000000191900011 |
| CS | ATAL | GS | 1919 | 12 | N0GS00000000191900012 |
| GS 1926 2 GS 1926 4 GS 1926 5 GS 1926 7 GS 1926 13 GS 1926 14 GS 1936 14 GS 1936 17 GS 1934 1 GS 1934 2 GS 1934 3 GS 1934 3 GS 1934 5 GS 1934 1 GS 1934 1 GS 1934 12 GS 1934 12 GS 1934 13 GS 1934 13 GS 1934 13 GS 1934 13 GS | ATAL | GS | 1926 | 1 | N0GS00000000192600001 |
| GS 1926 4 GS 1926 5 GS 1926 7 GS 1926 13 GS 1934 1 GS 1934 2 GS 1934 2 GS 1934 2 GS 1934 5 GS 1934 5 GS 1934 5 GS 1934 5 GS 1934 7 GS 1934 7 GS 1934 17 GS 1934 12 GS 1934 13 GS | ATAL | GS | 1926 | | N0GS00000000192600002 |
| GS 1996 S GS 1926 S GS 1926 8 GS 1926 13 GS 1926 14 GS 1926 17 GS 1926 18 GS 1934 0 GS 1934 1 GS 1934 2 GS 1934 2 GS 1934 5 GS 1934 6 GS 1934 6 GS 1934 7 GS 1934 7 GS 1934 7 GS 1934 7 GS 1934 13 | ATAL. | GS | 1926 | | N0GS00000000192600004 |
| GS 1996 7 GS 1926 18 GS 1926 14 GS 1926 14 GS 1926 17 GS 1934 1 GS 1934 1 GS 1934 2 GS 1934 4 GS 1934 4 GS 1934 5 GS 1934 6 GS 1934 6 GS 1934 6 GS 1934 7 GS 1934 12 GS 1934 13 GS 1934 13 GS 1934 13 GS 1934 14 | ATAL | GS | 1926 | 5 | N0GS00000000192600005 |
| GS 1996 8 GS 1926 13 GS 1926 14 GS 1936 17 GS 1934 1 GS 1934 1 GS 1934 2 GS 1934 3 GS 1934 3 GS 1934 4 GS 1934 5 GS 1934 5 GS 1934 5 GS 1934 6 GS 1934 17 GS 1934 12 GS 1934 12 GS 1934 12 GS 1934 13 GS 1934 13 GS 1934 13 GS 1934 13 | ATAL. | GS | 1926 | 7 | N0GS000000000192600007 |
| GS 1926 13 GS 1926 14 GS 1926 17 GS 1934 17 GS 1934 1 GS 1934 1 GS 1934 1 GS 1934 2 GS 1934 2 GS 1934 2 GS 1934 5 GS 1934 5 GS 1934 5 GS 1934 7 GS 1934 1 GS 1934 1 GS 1934 1 GS 1934 1 GS 1934 13 GS 1934 13 GS 1934 13 GS 1934 13 | ATAI. | GS | 1926 | | N0GS00000000192600008 |
| GS 1926 14 GS 1926 17 GS 1926 18 GS 1934 1 GS 1934 2 GS 1934 2 GS 1934 3 GS 1934 4 GS 1934 4 GS 1934 4 GS 1934 6 GS 1934 6 GS 1934 7 GS 1934 12 GS 1934 12 GS 1934 12 GS 1934 13 GS 1934 13 GS 1934 13 GS 1934 14 | ATAL. | GS | 1926 | | N0GS00000000192600013 |
| GS 1926 17 GS 1926 18 GS 1934 0 GS 1934 2 GS 1934 2 GS 1934 4 GS 1934 4 GS 1934 4 GS 1934 5 GS 1934 6 GS 1934 7 GS 1934 12 GS 1934 12 GS 1934 13 | ATAL | GS | 1926 | | N0GS00000000192600014 |
| GS 1926 18 GS 1934 1 GS 1934 1 GS 1934 2 GS 1934 3 GS 1934 3 GS 1934 3 GS 1934 4 GS 1934 5 GS 1934 5 GS 1934 7 GS 1934 12 GS 1934 12 GS 1934 12 GS 1934 13 | ATAL | GS | 1926 | | N0GS00000000192600017 |
| GS 1934 0 GS 1934 1 GS 1934 2 GS 1934 2 GS 1934 3 GS 1934 4 GS 1934 5 GS 1934 5 GS 1934 7 GS 1934 7 GS 1934 12 GS 1934 13 GS 1934 13 GS 1934 13 GS 1934 13 | ATAL | GS | 1926 | | N0GS00000000192600018 |
| GS 1934 1 GS 1934 2 GS 1934 2 GS 1934 4 GS 1934 4 GS 1934 6 GS 1934 7 GS 1934 7 GS 1934 12 GS 1934 12 GS 1934 12 GS 1934 13 GS 1934 13 GS 1934 14 | AIAL | GS | 1934 | 0 | N0GS00000000193400000 |
| GS 1934 2 GS 1934 3 GS 1934 3 GS 1934 4 GS 1934 6 GS 1934 7 GS 1934 17 GS 1934 12 GS 1934 12 GS 1934 13 GS 1934 13 GS 1934 13 GS 1934 14 | ATAL | GS | 1934 | 1 | N0GS00000000193400001 |
| GS 1994 3 GS 1934 4 GS 1934 4 GS 1934 5 GS 1934 7 GS 1934 17 GS 1934 12 GS 1934 12 GS 1934 13 GS 1934 13 GS 1934 13 GS 1934 13 | AIAL | S | 1934 | 7 | N0GS0000000193400002 |
| CS 1994 54 54 56 56 56 56 56 5 | ALAL | 93 | 1934 | C | NOCESCOCOCOCOCOCOCOCOCOCOCOCOCOCOCOCOCOCO |
| C C C C C C C C C C | AIAL | 55 | 1934 | 7 1 | NOGSCOOOCOUTS340004 |
| CS 1934 P | AIAL | 65 | 1934 | 2 | NOGSCOUDOUOLIB3400005 |
| GS 1934 7 GS 1934 12 GS 1934 13 GS 1934 13 | AIAL | 65 | 1934 | 9 | N0GS00000000193400006 |
| GS 1934 12 GS 1934 13 GS 1934 14 | ATAL | GS | 1934 | 7 | N0GS00000000193400007 |
| GS 1934 14 | ATAL | GS | 1934 | 12 | N0GS00000000193400012 |
| GS 1934 14 | ATAL | GS | 1934 | 13 | N0GS00000000193400013 |
| | AIAL | GS | 1934 | 14 | N0GS00000000193400014 |

| REGISTRATION DISTRICT FARM NUMBER | 1 ARINI NOINIBER FORTION NOINIBER | 1 | 710000000000000000000000000000000000000 | MANAZIIII NIATAI | 30 | 1200 | 22 | 200000000000000000000000000000000000000 |
|-----------------------------------|-----------------------------------|---------|--|------------------|----|-------|----|---|
| 98 | 1934 | | NOGS00000000193400016 | KWAZOLO-INATAL | 65 | 12596 | 32 | NOGSOOOOOOO |
| 55 | 1037 | 4 | NOGS0000000133400017 | KWAZULI-NATAI | 63 | 12596 | 25 | NOGSOOOOOO |
| 63 | 1934 | 24 NOG | N0GS00000000193400022 | KWAZULU-NATAL | 65 | 12596 | 35 | NOGS00000001 |
| GS | 1934 | _ | NOGS00000000193400025 | KWAZULU-NATAL | GS | 12596 | 40 | |
| GS | 1934 | 26 NOG | N0GS00000000193400026 | KWAZULU-NATAL | GS | 12596 | 41 | |
| GS | 1934 | Ш | N0GS00000000193400027 | KWAZULU-NATAL | GS | 12624 | 0 | N0GS000000001 |
| GS | 1969 | O NOG | N0GS00000000196900000 | KWAZULU-NATAL | GS | 12625 | 0 | N0GS000000001 |
| GS | 1969 | 1 NOG | N0GS00000000196900001 | KWAZULU-NATAL | GS | 12698 | 0 | |
| GS | 1969 | _ | N0GS00000000196900002 | KWAZULU-NATAL | GS | 12699 | 0 | |
| GS | 1969 | _ | N0GS00000000196900003 | KWAZULU-NATAL | GS | 12699 | 1 | N0GS000000001 |
| GS | 1969 | 4 NOG | N0GS00000000196900004 | KWAZULU-NATAL | GS | 12720 | 0 | |
| GS | 1969 | _ | N0GS00000000196900005 | KWAZULU-NATAL | GS | 12721 | 0 | |
| GS | 1969 | | N0GS00000000196900007 | KWAZULU-NATAL | GS | 12722 | 0 | |
| GS | 1973 | 0 NOG | N0GS00000000197300000 | KWAZULU-NATAL | GS | 12722 | 1 | |
| GS | 1973 | _ | N0GS00000000197300001 | KWAZULU-NATAL | GS | 12722 | 2 | N0GS00000000 |
| GS | 1978 | O NOG | N0GS00000000197800000 | KWAZULU-NATAL | GS | 12771 | 1 | N0GS000000000 |
| GS | 1978 | _ | N0GS00000000197800001 | KWAZULU-NATAL | GS | 12771 | 7 | N0GS000000001 |
| GS | 1978 | 2 N0G | N0GS00000000197800002 | KWAZULU-NATAL | GS | 12771 | 8 | N0GS000000001 |
| GS | 1978 | 3 NOG | N0GS00000000197800003 | KWAZULU-NATAL | GS | 12771 | 17 | N0GS000000001 |
| GS | 1978 | | N0GS00000000197800004 | KWAZULU-NATAL | GS | 12771 | 18 | N0GS000000001 |
| GS | 1978 | 5 NOG | N0GS00000000197800005 | KWAZULU-NATAL | GS | 12771 | 19 | NOGS000000001 |
| GS | 1978 | | N0GS00000000197800006 | KWAZULU-NATAL | GS | 12771 | 20 | |
| GS | 1978 | | N0GS00000000197800007 | KWAZULU-NATAL | GS | 12771 | 21 | N0GS000000001 |
| GS | 1978 | 8 NOG | N0GS00000000197800008 | KWAZULU-NATAL | GS | 12771 | 22 | NOGS00000000 |
| GS | 1978 | - | N0GS00000000197800009 | KWAZULU-NATAL | GS | 12771 | 23 | N0GS000000001 |
| GS GS | 1978 | | N0GS00000000197800010 | KWAZULU-NATAL | GS | 12771 | 24 | |
| GS | 1979 | O NOG | N0GS00000000197900000 | KWAZULU-NATAL | GS | 12811 | 0 | |
| GS | 1979 | 1 N0G | N0GS00000000197900001 | KWAZULU-NATAL | GS | 12813 | 0 | |
| GS | 1979 | | N0GS00000000197900002 | KWAZULU-NATAL | GS | 12828 | 0 | |
| GS | 1979 | | N0GS00000000197900003 | KWAZULU-NATAL | GS | 12830 | 0 | NOGS00000000 |
| GS | 1979 | _ | N0GS00000000197900004 | KWAZULU-NATAL | GS | 12835 | 0 | N0GS000000000 |
| GS | 1979 | - 1 | N0GS00000000197900005 | KWAZULU-NATAL | GS | 12835 | 1 | |
| GS | 1979 | | N0GS00000000197900006 | KWAZULU-NATAL | GS | 12835 | 2 | |
| GS | 1982 | O NOG | N0GS00000000198200000 | KWAZULU-NATAL | GS | 12837 | 0 | |
| GS | 1982 | 1 NOG | N0GS00000000198200001 | KWAZULU-NATAL | GS | 12838 | 0 | |
| GS | 1982 | 2 NOG | N0GS00000000198200002 | KWAZULU-NATAL | GS | 12839 | 0 | N0GS00000000 |
| GS | 1982 | | N0GS00000000198200034 | KWAZULU-NATAL | GS | 12859 | 0 | - 73 |
| GS | 2029 | 0 NOG | N0GS000000000202900000 | KWAZULU-NATAL | GS | 12887 | 1 | N0GS00000000 |
| GS | 2029 | 1 N0G | N0GS000000000202900001 | KWAZULU-NATAL | GS | 12887 | 2 | N0GS00000000 |
| GS | 2029 | | N0GS000000000202900002 | KWAZULU-NATAL | GS | 12887 | 3 | N0GS00000000 |
| GS | 2029 | 3 NOG | N0GS00000000202900003 | KWAZULU-NATAL | GS | 12887 | 4 | |
| GS | 2029 | | N0GS000000000202900004 | KWAZULU-NATAL | GS | 12887 | 5 | |
| GS | 2029 | 5 NOG | N0GS000000000202900005 | KWAZULU-NATAL | GS | 12887 | 9 | N0GS00000000 |
| GS | 2029 | | N0GS000000000202900006 | KWAZULU-NATAL | 65 | 12887 | 7 | |
| GS | 2029 | - 11 | N0GS00000000202900007 | KWAZULU-NATAL | 65 | 12887 | 80 | |
| GS | 2029 | \perp | N0GS000000000202900008 | KWAZULU-NATAL | 65 | 12887 | 6 | |
| GS | 2029 | 90N 6 | N0GS000000000202900009 | KWAZULU-NATAL | GS | 12887 | 10 | |
| GS | 2056 | 1 NOG | N0GS000000000205600001 | KWAZULU-NATAL | GS | 12887 | 11 | NOGS00000000 |
| GS | 2056 | 3 NOG | N0GS000000000205600003 | KWAZULU-NATAL | GS | 12887 | 12 | NOGS00000000 |
| GS | 2056 | | N0GS000000000205600004 | KWAZULU-NATAL | GS | 12887 | 13 | N0GS00000000 |
| GS | 2056 | 9 NOG | N0GS000000000205600006 | KWAZULU-NATAL | GS | 12887 | 14 | N0GS00000000 |
| GS | 2056 | 7 N0G | N0GS000000000205600007 | KWAZULU-NATAL | GS | 12887 | 15 | N0GS000000001 |
| GS | 2061 | 0 NOG | NOGS000000000000000000000000000000000000 | KWAZULU-NATAL | GS | 12887 | 16 | NOGS00000001 |
| | | | | | | 10077 | 10 | н |

| C I FARM NOMBER | STRICT FARM NUMBER PORTION NUMBER | LPI CODE | PROVINCE | REGISTRATION DISTRICT | FARM NUMBER | PORTION NUMBER | LPI CODE |
|-----------------|---|--------------------------|---------------------------------------|---|---|---|-----------------------|
| 2064 | | N0GS00(| KWAZULU-NATAL | 95 | 12887 | 20 | N0GS00000001288700020 |
| 2064 | 2 | N0GS000000000206400002 | KWAZULU-NATAL | 65 | 12887 | 21 | N0GS00000001288700021 |
| 2064 | 3 | N0GS000000000206400003 | KWAZULU-NATAL | \$9 | 12887 | 22 | N0GS00000001288700022 |
| 2064 | 4 | N0GS000000000206400004 | KWAZULU-NATAL | \$9 | 12887 | 23 | N0GS00000001288700023 |
| 2069 |) 6 | NOGS000000000206900000 | KWAZULU-NATAL | GS | 12887 | 24 | N0GS00000001288700024 |
| 2070 | 0 | NOGS00000000207000002 | KWAZULU-NATAL | GS | 12887 | 26 | N0GS00000001288700026 |
| 2070 | 0 | N0GS00000000207000003 | KWAZULU-NATAL | GS | 12887 | 27 | N0GS00000001288700027 |
| 2070 | 0 | N0GS00000000207000004 | KWAZULU-NATAL | GS | 12887 | 28 | N0GS00000001288700028 |
| 2071 | 1 | N0GS00000000207100000 | KWAZULU-NATAL | GS | 12887 | 29 | |
| 2071 | 1 | N0GS00000000207100001 | KWAZULU-NATAL | GS | 12887 | 30 | |
| 2071 | 1 | N0GS00000000207100002 | KWAZULU-NATAL | GS | 12887 | 31 | N0GS00000001288700031 |
| 2071 | 3 | N0GS00000000207100003 | KWAZULU-NATAL | GS | 12887 | 33 | N0GS00000001288700033 |
| 2071 | 1 | N0GS00000000207100004 | KWAZULU-NATAL | GS | 12887 | | N0GS00000001288700034 |
| 2071 | | | KWAZULU-NATAL | SĐ | 12887 | 35 | N0GS00000001288700035 |
| 2071 | | | KWAZULU-NATAL | GS | 12889 | | N0GS00000001288900000 |
| 2072 | | | KWAZULU-NATAL | SĐ | 12890 | | N0GS00000001289000000 |
| 2072 | 2 1 | . N0GS000000000207200001 | KWAZULU-NATAL | SĐ | 12892 | 0 | N0GS00000001289200000 |
| 2072 | 2 | N0GS000000000207200002 | KWAZULU-NATAL | SS | 12893 | | N0GS00000001289300000 |
| 2072 | 3 | N0GS000000000207200003 | KWAZULU-NATAL | 65 | 12905 | 4 | N0GS00000001290500004 |
| 2072 | 2 | N0GS000000000207200006 | KWAZULU-NATAL | GS | 12938 | 0 | N0GS00000001293800000 |
| 2072 | 2 | NOGS00000000000000008 | KWAZULU-NATAL | 89 | 12939 | | N0GS00000001293900000 |
| 2082 | 2 | NOGS000000000208200000 | KWAZULU-NATAL | GS | 12940 | | N0GS0000001294000000 |
| 2082 | 2 | N0GS000000000208200001 | KWAZULU-NATAL | GS GS | 12941 | | N0GS0000001294100000 |
| 2084 | 4 | NOGS000000000208400000 | KWAZULU-NATAL | 89 | 13091 | 0 | NOGS0000001309100000 |
| 2084 | 4 | NOGS000000000008400001 | KWAZULU-NATAL | \$5 | 13091 | | NOGS00000001309100001 |
| 2084 | 4 | N0GS0000000000084000002 | KWAZULU-NATAL | \$5 | 13091 | 2 | N0GS00000001309100002 |
| 2084 | 4 | N0GS000000000208400003 | KWAZULU-NATAL | SS | 13091 | c | NOGS00000001309100003 |
| 2084 | 4 | N0GS000000000208400004 | KWAZULU-NATAL | 65 | 13091 | 4 | N0GS00000001309100004 |
| 2094 | 4 | N0GS00000000209400001 | KWAZULU-NATAL | 65 | 13091 | 5 | N0GS00000001309100005 |
| 2094 | 2 | N0GS000000000209400002 | KWAZULU-NATAL | 95 | 13091 | 9 | N0GS00000001309100006 |
| 2094 | 3 | N0GS00000000209400003 | KWAZULU-NATAL | GS | 13091 | 7 | N0GS00000001309100007 |
| 2094 | 4 | N0GS00000000209400004 | KWAZULU-NATAL | GS | 13091 | 8 | N0GS00000001309100008 |
| 2094 | 4 | N0GS00000000209400005 | KWAZULU-NATAL | GS | 13091 | 6 | N0GS00000001309100009 |
| 2094 | 9 6 | N0GS00000000209400006 | KWAZULU-NATAL | SS | 13091 | 10 | N0GS00000001309100010 |
| 2094 | 7 | N0GS00000000209400007 | KWAZULU-NATAL | SS | 13091 | 11 | N0GS00000001309100011 |
| 2094 | | N0GS00000000209400008 | KWAZULU-NATAL | SĐ | 13091 | 13 | N0GS00000001309100013 |
| 2094 | 8 | N0GS000000000209400009 | KWAZULU-NATAL | GS | 13091 | 14 | N0GS00000001309100014 |
| 2094 | | N0GS000000000209400010 | KWAZULU-NATAL | SĐ | 13091 | 15 | N0GS00000001309100015 |
| 2094 | | | KWAZULU-NATAL | GS | 13091 | 16 | N0GS00000001309100016 |
| 2094 | | | KWAZULU-NATAL | GS | 13091 | | N0GS00000001309100017 |
| 2094 | | | KWAZULU-NATAL | GS | 13109 | | N0GS00000001310900000 |
| 2094 | | -10 | KWAZULU-NATAL | GS | 13191 | | N0GS0000001319100000 |
| 2094 | | | KWAZULU-NATAL | 65 | 13192 | | N0GS00000001319200000 |
| 2094 | | _ | KWAZULU-NATAL | 65 | 13247 | 0 | N0GS00000001324700000 |
| 2094 | 17 | N0GS00000000209400017 | KWAZULU-NATAL | GS | 13247 | 1 | N0GS00000001324700001 |
| 2094 | | | KWAZULU-NATAL | GS | 13247 | 2 | N0GS00000001324700002 |
| 2094 | | | KWAZULU-NATAL | GS | 13247 | 3 | N0GS00000001324700003 |
| 2094 | | | KWAZULU-NATAL | \$5 | 13247 | 4 | N0GS00000001324700004 |
| 2094 | | | KWAZULU-NATAL | GS | 13247 | 5 | N0GS00000001324700005 |
| 2094 | 4 22 | N0GS000000000209400022 | KWAZULU-NATAL | 59 | 13247 | 9 | N0GS00000001324700006 |
| 2094 | 4 23 | N0GS00000000209400023 | KWAZULU-NATAL | 65 | 13247 | 7 | N0GS00000001324700007 |
| 2099 | 9 | . N0GS000000000209900001 | KWAZULU-NATAL | 95 | 13247 | 8 | N0GS00000001324700008 |
| 2099 | 9 | N0GS00000000209900002 | KWAZULU-NATAL | GS | 13247 | 6 | N0GS00000001324700009 |
| 2099 | 6 | N0GS00000000209900003 | KWAZULU-NATAL | 65 | 13247 | 10 | |
| 2099 | 7 | N0GS000000000209900004 | KWAZULU-NATAL | GS | 13247 | 11 | NOGS00000001324700011 |
| | 2096 2010 2010 2010 2010 2010 2010 2010 201 | | 8 8 8 8 8 8 8 8 8 8 8 8 8 8 8 8 8 8 8 | NIGSSONOCOORDOZOSAGOOOO NIGSSONOCOOOOOZOSAGOOOO NIGSSONOCOOOOOZOSAGOOOO NIGSSONOCOOOOOZOSTOTOOOO NIGSSONOCOOOOOZOSTOTOOOO NIGSSONOCOOOOOZOSTOTOOOO NIGSSONOCOOOOOZOSTOTOOOO NIGSSONOCOOOOOZOSTOTOOOO NIGSSONOCOOOOOZOSTOTOOOO NIGSSONOCOOOOOZOSTOTOOOO NIGSSONOCOOOOOZOSTOTOOOO NIGSSONOCOOOOOZOSTOTOOOO NIGSSONOCOOOOOZOSTOOOOO NIGSSONOCOOOOOZOSTOOOOO NIGSSONOCOOOOZOSTOOOOO NIGSSONOCOOOOOZOSTOOOOO NIGSSONOCOOOOZOSTOOOOO NIGSSONOCOOOOOZOSTOOOOO NIGSSONOCOOOOZOSTOOOOO NIGSSONOCOOOOZOSTOOOOOO NIGSSONOCOOOOZOSTOOOOOO NIGSSONOCOOOOZOSTOOOOOOO NIGSSONOCOOOOZOSTOOOOOOOOOOOOOOOOOOOOOOOOOOOOOO | NIGSSONOCOORDOZOSAGOOOO NIGSSONOCOOOOOZOSAGOOOO NIGSSONOCOOOOOZOSAGOOOO NIGSSONOCOOOOOZOSTOTOOOO NIGSSONOCOOOOOZOSTOTOOOO NIGSSONOCOOOOOZOSTOTOOOO NIGSSONOCOOOOOZOSTOTOOOO NIGSSONOCOOOOOZOSTOTOOOO NIGSSONOCOOOOOZOSTOTOOOO NIGSSONOCOOOOOZOSTOTOOOO NIGSSONOCOOOOOZOSTOTOOOO NIGSSONOCOOOOOZOSTOTOOOO NIGSSONOCOOOOOZOSTOOOOO NIGSSONOCOOOOOZOSTOOOOO NIGSSONOCOOOOZOSTOOOOO NIGSSONOCOOOOOZOSTOOOOO NIGSSONOCOOOOZOSTOOOOO NIGSSONOCOOOOOZOSTOOOOO NIGSSONOCOOOOZOSTOOOOO NIGSSONOCOOOOZOSTOOOOOO NIGSSONOCOOOOZOSTOOOOOO NIGSSONOCOOOOZOSTOOOOOOO NIGSSONOCOOOOZOSTOOOOOOOOOOOOOOOOOOOOOOOOOOOOOO | WIGSCONDODOZGEGOROUS WAZALU-MATA GS | NGGS0000000202600009 |

| NGSS00000001132470
| NGSS00000001132470
| NGSS00000001132470
| NGSS000000011338400
| NGSS000000011348500
| NGSS00000001140900
| NGSS000000001140900

| PROVINCE | REGISTRATION DISTRICT FARM NUMBER PORTION NUMBER | FARM NUMBER POR | TION NUMBER | LPI CODE | PROVINCE | REGISTRATION DISTRICT | FARM NUN |
|----------------|--|-----------------|-------------|---|----------------|-----------------------|----------|
| KWAZULU-NATAL | 65 | 2125 | 0 | N0GS000000000212500000 | KWAZULU-NATAL | 65 | |
| KWAZULU-NATAL | GS | 2125 | T | N0GS00000000212500001 | KWAZULU-NATAL | 95 | |
| KWAZULU-NATAL | GS | 2125 | 2 | N0GS00000000212500002 | KWAZULU-NATAL | \$9 | |
| KWAZULU-NATAL | GS | 2125 | 5 | N0GS00000000212500005 | KWAZULU-NATAL | GS | |
| KWAZULU-NATAL | GS | 2125 | 9 | N0GS00000000212500006 | KWAZULU-NATAL | GS | |
| KWAZULU-NATAL | GS | 2125 | 7 | N0GS00000000212500007 | KWAZULU-NATAL | GS | |
| KWAZULU-NATAL | GS | 2125 | 8 | N0GS00000000212500008 | KWAZULU-NATAL | GS | |
| KWAZULU-NATAL | GS | 2125 | 6 | N0GS00000000212500009 | KWAZULU-NATAL | GS | |
| KWAZULU-NATAL | GS | 2125 | 10 | N0GS00000000212500010 | KWAZULU-NATAL | GS | |
| KWAZULU-NATAL | GS | 2125 | 11 | N0GS00000000212500011 | KWAZULU-NATAL | GS | |
| KWAZULU-NATAL | GS | 2125 | 12 | N0GS00000000212500012 | KWAZULU-NATAL | GS | |
| KWAZULU-NATAL | GS | 2125 | 13 | N0GS00000000212500013 | KWAZULU-NATAL | GS | |
| KWAZULU-NATAL | GS | 2125 | 14 | N0GS00000000212500014 | KWAZULU-NATAL | GS | |
| KWAZULU-NATAL | GS | 2125 | 15 | N0GS00000000212500015 | KWAZULU-NATAL | GS | |
| KWAZULU-NATAL | GS | 2125 | 16 | N0GS00000000212500016 | KWAZULU-NATAL | GS | |
| KWAZULU-NATAL | GS | 2125 | 17 | N0GS000000000212500017 | KWAZULU-NATAL | GS | |
| KWAZULU-NATAL | GS | 2125 | 18 | N0GS000000000212500018 | KWAZULU-NATAL | GS | |
| KWAZULU-NATAL | GS | 2125 | 19 | N0GS000000000212500019 | KWAZULU-NATAL | GS | |
| KWAZULU-NATAL | 65 | 2125 | 20 | N0GS000000000212500020 | KWAZULU-NATAL | S9 | |
| KWAZULU-NATAL | GS | 2126 | 1 | N0GS00000000212600001 | KWAZULU-NATAL | GS | |
| KWAZULU-NATAL | GS | 2126 | 2 | N0GS00000000212600002 | KWAZULU-NATAL | GS | |
| KWAZULU-NATAL | GS | 2126 | 3 | N0GS00000000212600003 | KWAZULU-NATAL | GS | |
| KWAZULU-NATAL | GS | 2126 | 4 | N0GS00000000212600004 | KWAZULU-NATAL | GS | |
| KWAZULU-NATAL | GS | 2126 | 5 | N0GS000000000212600005 | KWAZULU-NATAL | GS | |
| KWAZULU-NATAL | GS | 2126 | 9 | N0GS00000000212600006 | KWAZULU-NATAL | GS | |
| KWAZULU-NATAL | GS | 2127 | 0 | N0GS000000000212700000 | KWAZULU-NATAL | GS | |
| KWAZULU-NATAL | GS | 2127 | 1 | N0GS000000000212700001 | KWAZULU-NATAL | GS | |
| KWAZULU-NATAL | GS | 2127 | 2 | N0GS000000000212700002 | KWAZULU-NATAL | GS | |
| KWAZULU-NATAL | GS | 2127 | 4 | N0GS000000000212700004 | KWAZULU-NATAL | GS | |
| KWAZULU-NATAL | GS | 2127 | 5 | N0GS000000000212700005 | KWAZULU-NATAL | 68 | |
| KWAZULU-NATAL | GS | 2127 | 9 | N0GS00000000212700006 | KWAZULU-NATAL | GS | |
| KWAZULU-NATAL | GS | 2127 | 10 | N0GS00000000212700010 | KWAZULU-NATAL | GS | |
| KWAZULU-NATAL | GS | 2128 | 0 | N0GS00000000212800000 | KWAZULU-NATAL | GS | |
| KWAZULU-NATAL | GS | 2132 | 0 | N0GS00000000213200000 | KWAZULU-NATAL | 65 | |
| KWAZULU-NATAL | GS | 2132 | н | N0GS00000000213200001 | KWAZULU-NATAL | GS | |
| KWAZULU-NATAL | GS | 2132 | 3 | N0GS00000000213200003 | KWAZULU-NATAL | GS | |
| KWAZULU-NATAL | GS | 2132 | 4 | N0GS00000000213200004 | KWAZULU-NATAL | GS | |
| KWAZULU-NATAL | GS | 2132 | S | N0GS00000000213200005 | KWAZULU-NATAL | 65 | |
| KWAZULU-NATAL | GS | 2132 | 9, | N0GS00000000213200006 | KWAZULU-NATAL | GS | |
| KWAZULU-NATAL | 35 | 7150 | 1 | NUGS00000000215000001 | KWAZULU-NATAL | GS GS | |
| KWAZULU-NATAL | S | 7150 | 4 0 | NUGSOUGOOOGS TEOOGOGS | KWAZULU-NATAL | روی | |
| NWAZULU-NATAL | c go | 2133 | 0 6 | NOGSOCOCOCOCOCOCOCOCOCOCOCOCOCOCOCOCOCOCO | NWAZOLU-IVATAL | S.D. | |
| KWAZULU-IVALAL | 55 | 777 | 0 1 | NUGSUUUUUUUZTS4UUUU | KWAZULU-IVATAL | 90 | |
| KWAZULU-NAIAL | GS GS | 2159 | 0 | N0GS00000000215900000 | KWAZULU-NAIAL | GS | |
| KWAZULU-NATAL | GS | 2174 | 1 | N0GS00000000217400001 | KWAZULU-NATAL | GS | |
| KWAZULU-NATAL | GS | 2174 | 2 | N0GS00000000217400002 | KWAZULU-NATAL | GS | |
| KWAZULU-NATAL | GS | 2174 | . 3 | N0GS00000000217400003 | KWAZULU-NATAL | GS | |
| KWAZULU-NATAL | GS | 2174 | 4 | N0GS00000000217400004 | KWAZULU-NATAL | \$9 | |
| KWAZULU-NATAL | GS | 2174 | 2 | N0GS00000000217400005 | KWAZULU-NATAL | 89 | |
| KWAZULU-NATAL | GS | 2179 | 0 | N0GS00000000217900000 | KWAZULU-NATAL | GS | |
| KWAZULU-NATAL | GS | 2179 | 1 | N0GS00000000217900001 | KWAZULU-NATAL | 65 | |
| KWAZULU-NATAL | GS | 2179 | 3 | N0GS00000000217900003 | KWAZULU-NATAL | 68 | |
| KWAZULU-NATAL | GS | 2179 | 5 | N0GS00000000217900005 | KWAZULU-NATAL | 65 | |
| KWAZULU-NATAL | GS | 2179 | 9 | N0GS000000000217900006 | KWAZULU-NATAL | GS | |
| KWAZULU-NATAL | GS | 2179 | 8 | N0GS00000000217900008 | KWAZULU-NATAL | GS | |
| | | | | | | | |

| ICT FARM NUMBE | FARM NUMBER PORTION NUMBER | LPI CODE | PROVINCE | REGISTRATION DISTRICT | FARM NUMBER | PORTION NUMBER | LPI CODE |
|----------------|----------------------------|---|-----------------|-----------------------|-------------|----------------|--|
| 21 | | N0GS000 | KWAZULU-NATAL | 65 | 16 | 0 | N0GS00000001439700000 |
| 21 | 79 10 | N0GS00000000217900010 | KWAZULU-NATAL | 65 | 14398 | 0 N | 10GS00000001439800000 |
| 2180 | 80 | N0GS00000000218000000 | KWAZULU-NATAL | 65 | 14540 | 0 N | N0GS00000001454000000 |
| 21 | 80 1 | N0GS00000000218000001 | KWAZULU-NATAL | 65 | 14540 | 1 N | N0GS00000001454000001 |
| 21 | 2180 4 | N0GS00000000218000004 | KWAZULU-NATAL | 65 | 14540 | 2 N | NOGS00000001454000002 |
| 21 | 2180 5 | N0GS00000000218000005 | KWAZULU-NATAL | GS | 14639 | N 0 | N0GS00000001463900000 |
| 21. | 2180 6 | Ш | KWAZULU-NATAL | GS | 14652 | | N0GS00000001465200000 |
| 21 | 2180 7 | N0GS0000000218000007 | KWAZULU-NATAL | GS | 14784 | 0 | N0GS00000001478400000 |
| 21. | | | KWAZULU-NATAL | GS | 14784 | 1 1 | N0GS0000001478400001 |
| 21 | 2180 | | KWAZULU-NATAL | GS | 14784 | 2 N | N0GS00000001478400002 |
| 21. | 2182 0 | N0GS00000000218200000 | KWAZULU-NATAL | GS | 14784 | 8 | N0GS00000001478400003 |
| 21. | 82 1 | N0GS00000000218200001 | KWAZULU-NATAL | GS | 14784 | 4 | N0GS00000001478400004 |
| 21. | 2183 0 | N0GS00000000218300000 | KWAZULU-NATAL | GS | 5249 | 2 N | N0GS00000000524900002 |
| 2183 | 83 1 | N0GS00000000218300001 | KWAZULU-NATAL | GS | 5255 | 0 0 | N0GS00000000525500000 |
| 21 | 87 0 | N0GS00000000218700000 | KWAZULU-NATAL | GS | 5255 | 2 N | N0GS000000000525500002 |
| 21. | 2187 1 | N0GS00000000218700001 | KWAZULU-NATAL | GS | 5255 | 17 N | N0GS00000000525500017 |
| 21. | 2187 2 | N0GS00000000218700002 | KWAZULU-NATAL | GS | 5255 | 18 N | N0GS00000000525500018 |
| 21. | 0 68 | N0GS00000000218900000 | KWAZULU-NATAL | GS | 5255 | N 61 | N0GS00000000525500019 |
| 21. | 1 1 | N0GS00000000218900001 | KWAZULU-NATAL | GS | 5255 | 20 N | N0GS00000000525500020 |
| 21 | 89 | N0GS00000000218900002 | KWAZULU-NATAL | GS | 5255 | | NOGS000000000525500021 |
| 21. | 2189 | N0GS00000000218900003 | KWAZULU-NATAL | GS | 5255 | | NOGS000000000525500022 |
| 21. | 89 | N0GS00000000218900004 | KWAZULU-NATAL | GS | 5255 | | NOGS000000000525500023 |
| 21, | 2189 | N0GS00000000000000000000000000000000000 | KWAZULU-NATAL | 65 | 5256 | | NOGS00000000525600000 |
| 21, | 68 | NOGS00000000000000 | KW/AZUIT-NATAI | 55 | 5258 | | NOGS000000000525600001 |
| 11.0 | 00 | MOC.500000000018000011 | VWAZIII I NATAI | 39 | F217 | 1 0 | NOCECODO O O O O O O O O O O O O O O O O O O |
| 31 | 2109 | 1 | KWAZOLO-INATAL | 55 | 7120 | | NOGS000000531700001 |
| 21 | | 1 | NWAZOEO-IVALAL | 50 | 1100 | 1 6 | Nocesta Cooperation |
| 21 | 000 | | MWAZOLO-NATAL | 33 | 331/ | N 2 | NOGS000000331/00002 |
| 77 | | _ | NWAZULU-NATAL | 63 | 73T | - | 1005050000000031700003 |
| 77 | 30 | NUCSUNDOUNDSTANDOUNT | KWAZULU-NATAL | 65 | 531/ | | NUGSUUUUUUUUS31 /00004 |
| 21 | 90 | N0GS0000000219000002 | KWAZULU-NATAL | GS | 5322 | 0 | N0GS00000000532200000 |
| 21 | 91 | N0GS00000000219100002 | KWAZULU-NATAL | GS | 5322 | _ | N0GS00000000532200001 |
| 2191 | 91 | N0GS0000000219100003 | KWAZULU-NATAL | GS | 2330 | 0 | N0GS00000000533000000 |
| 2191 | 91 | N0GS00000000219100004 | KWAZULU-NATAL | GS | 5330 | | N0GS00000000533000001 |
| 21 | 92 2 | N0GS00000000219200002 | KWAZULU-NATAL | GS | 5335 | | N0GS00000000533500000 |
| 21 | 2192 3 | N0GS00000000219200003 | KWAZULU-NATAL | GS | 5405 | 0 | N0GS00000000540500000 |
| 21 | 2196 0 | N0GS00000000219600000 | KWAZULU-NATAL | GS | 5405 | T I | NOGS000000000540500001 |
| 21 | 2196 1 | N0GS00000000219600001 | KWAZULU-NATAL | GS | 5453 | 0 | N0GS00000000545300000 |
| 21 | 2196 | N0GS00000000219600002 | KWAZULU-NATAL | GS | 5453 | | N0GS00000000545300001 |
| 21 | 2196 3 | N0GS00000000219600003 | KWAZULU-NATAL | GS | 5477 | 0 | N0GS00000000547700000 |
| 21 | 96 | N0GS00000000219600004 | KWAZULU-NATAL | GS | 5593 | H N | NOGS00000000559300001 |
| 21 | 2196 5 | N0GS00000000219600005 | KWAZULU-NATAL | GS | 5593 | | N0GS00000000559300002 |
| 21 | 9 96 | _ | KWAZULU-NATAL | GS | 5593 | - | N0GS00000000559300003 |
| 21 | 96 | N0GS00000000219600007 | KWAZULU-NATAL | GS | 5593 | | N0GS00000000559300004 |
| 21 | 2196 8 | N0GS00000000219600008 | KWAZULU-NATAL | GS | 5593 | 2 | NOGS000000000559300005 |
| 22 | 2208 | Ш | KWAZULU-NATAL | GS | 5593 | 9 e | N0GS00000000559300006 |
| 22 | 2208 | N0GS00000000220800001 | KWAZULU-NATAL | 68 | 5593 | 7 N | N0GS000000000559300007 |
| 22 | 2208 3 | N0GS00000000220800003 | KWAZULU-NATAL | 65 | 2293 | 8 8 | N0GS000000000559300008 |
| 22 | 2208 | N0GS00000000220800004 | KWAZULU-NATAL | GS | 5593 | N 6 | NOGS000000000559300009 |
| 22 | 2208 | N0GS00000000220800005 | KWAZULU-NATAL | GS | 5679 | 0 N | NOGS000000000567900000 |
| 22 | 2208 | N0GS00000000220800006 | KWAZULU-NATAL | 65 | 2889 | N 0 | N0GS00000000568800000 |
| 23 | 2365 0 | N0GS00000000236500000 | KWAZULU-NATAL | 68 | 2688 | 1 N | N0GS00000000568800001 |
| 2365 | 1 1 | N0GS00000000236500001 | KWAZULU-NATAL | 65 | 2888 | 2 N | N0GS000000000568800002 |
| 23 | 65 2 | N0GS000000000236500002 | KWAZULU-NATAL | 65 | 8895 | 3 N | NOGS000000000568800003 |
| 23 | 93 | N0GS00000000236500003 | KWAZULU-NATAL | GS | 2688 | 4 N | N0GS00000000568800004 |
| 23 | 2365 4 | N0GS00000000236500004 | KWAZULU-NATAL | GS | 2688 | 2 N | 5 N0GS00000000568800005 |
| | | | | | | | |

| LPI | NOGS000000 | NOGS000000 | NOGS000000 | NOGS00000C | NOGSOOOOC | NOGSOOOOC | NOGS00000C | NOGS00000C | NOGS00000C | NOGS00000C | NOGSOOOOC | NOGSOOOOOC | NOGS00000C | NOGS00000C | N0GS00000C | NOGS00000C | NOGS00000C | NOGS00000C | NOGSOOOOC | NOGSOOOOC | NOGS00000C | NOGS00000C | NOGS00000C | NOGS00000C | NOGSOOOOC | NOGSOOOOC | NOGS00000C | NOGS00000C | NOGSOOOOC | NOGS00000C | NOGS00000C | NOGS00000C | NOGS00000C | NOGS00000C | NOGS00000C | NOGS00000C | NOGS00000C | NOGS00000C | NOGS00000C | NOGS00000C | NOGS00000C | N0GS00000C | NOGSOOOOOC | NOGSOOOOOC | NOGS00000C | NOGS00000C | NOGS00000C | N0GS00000C | NOGS00000C | N0GS000000 | N0GS00000C | N0GS00000C | N0GS000000C | N0GS00000C | NOGS00000C |
|--|------------------------|-----------------------|------------------------|------------------------|-----------------------|------------------------|-----------------------|-----------------------|-----------------------|-----------------------|-----------------------|-----------------------|------------------------|------------------------|------------------------|------------------------|------------------------|------------------------|------------------------|------------------------|------------------------|------------------------|------------------------|------------------------|------------------------|-----------------------|------------------------|------------------------|------------------------|------------------------|-----------------------|------------------------|------------------------|------------------------|------------------------|-----------------------|------------------------|-----------------------|------------------------|------------------------|------------------------|-----------------------|------------------------|------------------------|------------------------|-----------------------|------------------------|------------------------|-----------------------|-----------------------|-----------------------|------------------------|-----------------------|------------------------|------------------------|
| PORTION NUMBER | 7 | 00 | 6 | 0 | T | 2 | 3 | 4 | 5 | 9 | 8 | 6 | 12 | 13 | 14 | 15 | 0 | 1 | 2 | m | 4 | 0 | 0 | 1 | 0 | 1 | 2 | 0 | 1 | 0 | 3 | 0 | 2 | 3 | 4 | 5 | 9 | 0 | 1 | 0 | 0 | 0 | 1 | 2 | 3 | 4 | 5 | 9 | 0 | 1 | 0 | 1 | 0 | 1 | Ю |
| FARM NUMBER | 2688 | 5688 | 2688 | 0695 | 0695 | 0695 | 2690 | 0695 | 2690 | 2690 | 0695 | 2690 | 2690 | 2690 | 2690 | 2690 | 5693 | 5693 | 5693 | 5693 | 5693 | 5711 | 5823 | 5823 | 5865 | 2985 | 2985 | 5955 | 5955 | 6426 | 6426 | 6582 | 6582 | 6582 | 6582 | 6582 | 6582 | 6864 | 6864 | 7083 | 7236 | 7584 | 7584 | 7584 | 7584 | 7584 | 7584 | 7584 | 7663 | 7814 | 7854 | 7854 | 7891 | 7891 | 0262 |
| REGISTRATION DISTRICT | GS | GS | GS | 65 | 65 | 65 | GS | gs | GS | GS | SB | GS | 65 | 98 | GS | GS GS | GS | GS | GS | GS | 65 | 65 | 65 | 65 | GS | GS | 65 | GS | GS | GS | GS | GS | GS | GS | GS | GS | GS | GS | GS | GS | GS | GS | 65 | GS | GS | 65 | GS | 65 | GS |
| PROVINCE | KWAZULU-NATAL | KWAZULU-NATAL | KWAZULU-NATAL | KWAZULU-NATAL | KWAZULU-NATAL | KWAZULU-NATAL | KWAZULU-NATAL | KWAZULU-NATAL | KWAZULU-NATAL | KWAZULU-NATAL | KWAZULU-NATAL | KWAZULU-NATAL | KWAZULU-NATAL | KWAZULU-NATAL | KWAZULU-NATAL | KWAZULU-NATAL | KWAZULU-NATAL | KWAZULU-NATAL | KWAZULU-NATAL | KWAZULU-NATAL | KWAZULU-NATAL | KWAZULU-NATAL | KWAZULU-NATAL | KWAZULU-NATAL | KWAZULU-NATAL | KWAZULU-NATAL | KWAZULU-NATAL | KWAZULU-NATAL | KWAZULU-NATAL | KWAZULU-NATAL | KWAZULU-NATAL | KWAZULU-NATAL | KWAZULU-NATAL | KWAZULU-NATAL | KWAZULU-NATAL | KWAZULU-NATAL | KWAZULU-NATAL | KWAZULU-NATAL | KWAZULU-NATAL | KWAZULU-NATAL | KWAZULU-NATAL | KWAZULU-NATAL | KWAZULU-NATAL | KWAZULU-NATAL | KWAZULU-NATAL | KWAZULU-NATAL | KWAZULU-NATAL | KWAZULU-NATAL | KWAZULU-NATAL | KWAZULU-NATAL | KWAZULU-NATAL | KWAZULU-NATAL | KWAZULU-NATAL | KWAZULU-NATAL | KWAZULU-NATAL |
| | | | | | | 22 W | | | | | | | 7.7. | | | 114 | | | | | 00. | | | | | | | | 5. 0 | | | | | | | | | | | | | | | | | | | | 96 | | | | | | |
| LPI CODE | N0GS000000000237800000 | N0GS00000000237800001 | N0GS000000000237800002 | N0GS000000000238000000 | N0GS00000000238000002 | N0GS000000000238100003 | N0GS00000000238100004 | N0GS00000000238400000 | N0GS00000000238400001 | N0GS00000000238400002 | N0GS00000000238400004 | N0GS00000000238400005 | N0GS000000000238400006 | N0GS000000000238400007 | NOGS000000000238400008 | N0GS000000000238400009 | N0GS000000000238400010 | N0GS000000000238400011 | N0GS000000000238400012 | N0GS000000000238400013 | N0GS000000000238400014 | N0GS000000000238400015 | N0GS000000000238400016 | N0GS000000000238400017 | N0GS000000000238400018 | N0GS00000000238400019 | N0GS000000000238400020 | N0GS000000000238400021 | N0GS000000000238400022 | N0GS000000000238400023 | N0GS00000000238400024 | N0GS000000000238400025 | N0GS000000000238400026 | N0GS000000000238400029 | N0GS000000000238400030 | N0GS00000000238400039 | N0GS000000000238400041 | N0GS00000000238400043 | N0GS000000000238400045 | N0GS000000000238400046 | N0GS000000000238400047 | N0GS00000000238500000 | N0GS000000000238500001 | N0GS000000000238500002 | N0GS000000000238500003 | N0GS00000000238500004 | N0GS000000000238500005 | N0GS000000000238500006 | N0GS00000000238500007 | N0GS00000000238500008 | N0GS00000000238500009 | N0GS000000000238500010 | N0GS00000000294700000 | N0GS000000000294700001 | N0GS000000000294700002 |
| PORTION NUMBER | 0 | 1 | 2 | 0 | 2 | 8 | 4 | 0 | 1 | 2 | 4 | S | 9 | 7 | 8 | | 10 | | 12 | 13 | | | | | 18 | 19 | 20 | 21 | 22 | 23 | 24 | 25 | 52 | | 30 | 39 | | 43 | 45 | 917 | 47 | 0 | 1 | 2 | 3 | 4 | 5 | 9 | | 8 | | 1 | 0 | | 2 |
| FARM NUMBER | 2378 | 2378 | 2378 | 2380 | 2380 | 2381 | 2381 | 2384 | 2384 | 2384 | 2384 | 2384 | 2384 | 2384 | 2384 | 2384 | 2384 | 2384 | 2384 | 2384 | 2384 | 2384 | 2384 | 2384 | 2384 | 2384 | 2384 | 2384 | 2384 | 2384 | 2384 | 2384 | 2384 | 2384 | 2384 | 2384 | 2384 | 2384 | 2384 | 2384 | 2384 | 2385 | 2385 | 2385 | 2385 | 2385 | 2385 | 2385 | 2385 | 2385 | 2385 | 2385 | 2947 | 2947 | 2947 |
| REGISTRATION DISTRICT FARM NUMBER PORTION NUMBER | GS | es | GS | 65 | 65 | S9 | GS | GS | GS | GS | gs | GS | 65 | GS GS | GS | GS | 65 | 65 | 99 | 99 | S9 | GS | GS. | 65 | GS | GS | GS | GS | GS | GS | GS | GS | GS | 65 | GS | GS | GS GS | GS. | GS. | GS | GS | GS | GS | GS | 65 | GS | GS | GS | es |
| | KWAZULU-NATAL | KWAZULU-NATAL | KWAZULU-NATAL | KWAZULU-NATAL | KWAZULU-NATAL | KWAZULU-NATAL | KWAZULU-NATAL | KWAZULU-NATAL | KWAZULU-NATAL | KWAZULU-NATAL | KWAZULU-NATAL | KWAZULU-NATAL | KWAZULU-NATAL | KWAZULU-NATAL | KWAZULU-NATAL | KWAZULU-NATAL | KWAZULU-NATAL | KWAZULU-NATAL | KWAZULU-NATAL | KWAZULU-NATAL | KWAZULU-NATAL | KWAZULU-NATAL | KWAZULU-NATAL | KWAZULU-NATAL | KWAZULU-NATAL | KWAZULU-NATAL | KWAZULU-NATAL | KWAZULU-NATAL | KWAZULU-NATAL | KWAZULU-NATAL | KWAZULU-NATAL | KWAZULU-NATAL | KWAZULU-NATAL | KWAZULU-NATAL | KWAZULU-NATAL | KWAZULU-NATAL | KWAZULU-NATAL | KWAZULU-NATAL | KWAZULU-NATAL | KWAZULU-NATAL | KWAZULU-NATAL | KWAZULU-NATAL | KWAZULU-NATAL | KWAZULU-NATAL | KWAZULU-NATAL | KWAZULU-NATAL | KWAZULU-NATAL | KWAZULU-NATAL | KWAZULU-NATAL | KWAZULU-NATAL | KWAZULU-NATAL | KWAZULU-NATAL | KWAZULU-NATAL | KWAZULU-NATAL | KWAZULU-NATAL |

12/3/346

| - | TOIGTD ATION DICTOR | CANADA MILABORD | CTCCALLIA IACITOCO | 1900 | TOWNOOD | TOIGTE MOIT ACTOING | CLOSE IN SEC. | di de di lie do Lindo | 1000 |
|------|---------------------|-----------------------|--------------------|---|-----------------|-----------------------|-----------------|-----------------------|---|
| _ | V DISTRICT | FARIN NOINIBER PORTIO | PORTION NOINIBER | NOCESSON CODE | PROVINCE | REGISTRATION DISTRICT | FAKINI NOINIBER | PORTION NOINIBER | IPI CODE |
| 141 | 55 | 7500 | | NOG20000000234700003 | WWAZOLO-IVATAL | 93 | 199T | 0 + | NOC50000000007000000000000000000000000000 |
| A L | 25 | 2947 | 4 | N0GS00000000394700004 | KWAZULU-INATAL | 95 | 7991 | T | NOGS00000000079910000 |
| 7 Y | 93 | 7747 | 6 9 | N0GS00000000294700003 | KWAZULU-INATAL | 93 | 8160 | 7 | NOGSODODODODOS 160000 |
| 1/2 | 55 | 7566 | | NOCSO00000000000000000000000000000000000 | WWAZULU-NATAL | 63 | 0100 | 0 + | NOCSOCOCOCOCOSTOCOCO |
| TAI | 50 | 2966 | | NOGS00000023900000 | KWAZIIII-NATAI | 55 | 8173 | 1 0 | NOGSODODODO 8173000 |
| 1 2 | 3 | 2002 | | NOGSOCOCOCOCOCOCOCOCOCOCOCOCOCOCOCOCOCOCO | WWAZULU NATAL | 5 | V010 | | NOGSOOOOOOOOST/3000 |
| Z Z | GS GS | 2966 | 7 8 | N0GS00000000000000000000000000000000000 | KWAZULU-NATAL | 65 | 8738 | | N0GS000000008238000 |
| TAL | es | 3134 | 0 | N0GS0000000313400000 | KWAZULU-NATAL | GS | 8238 | - | NOGS0000000082380000 |
| TAL | es | 3134 | | N0GS0000000313400001 | KWAZULU-NATAL | GS | 8250 | 0 | NOGS0000000082500000 |
| Z | GS | 3134 | 2 | N0GS0000000313400002 | KWAZULU-NATAL | GS | 8270 | 0 | NOGS00000000082700000 |
| I | GS | 3161 | - | N0GS0000000316100001 | KWAZULU-NATAL | GS | 8281 | + | NOGS0000000082810000 |
| Ā | GS | 3162 | | N0GS0000000316200003 | KWAZULU-NATAL | 65 | 8281 | | NOGS00000000082810000 |
| 1 | 30 | 3165 | | NOGSOOOOOOO31650000 | VAVAZIIII NATAI | 3 | 5000 | | 0000E8C80000000000000000000000000000000 |
| 1/1 | 55 | 2165 | | NOCECUCOCOCOCOCOCOCOCOCOCOCOCOCOCOCOCOCOC | MWAZIIII NATAI | 33 | 0700 | | NOCEOGOOOOOOOOOOOOO |
| TAL. | 3 | COTC | | TODOOG STEDOOGOOGOON | NWAZULU-NATAL | 93 | 4979 | 0 + | NOC500000000082840000 |
| 7 : | 200 | 2204 | T C | Nogsonononossational | NWAZOLO-IVATAL | cg cg | 4028 | 7 | NOGSCOOLOGGCCCCCCCCCCCCCCCCCCCCCCCCCCCCCC |
| I AL | 3 | 3284 | 7 | NUGSUUUUUU328400002 | KWAZULU-NATAL | 500 | 8338 | 0 | NOGSCOOLONGSSSCOOL |
| IAL. | GS GS | 3284 | 8 | N0GS00000000328400003 | KWAZULU-NATAL | GS | 8338 | 2 | N0GS00000000083380000 |
| TAL | GS | 3284 | 4 | N0GS0000000328400004 | KWAZULU-NATAL | 65 | 8468 | 0 | N0GS00000000084680000 |
| TAL | GS | 3284 | 7 | N0GS00000000328400007 | KWAZULU-NATAL | 65 | 8510 | 0 | NOGS00000000085100000 |
| TAL | GS GS | 3284 | 10 | N0GS00000000328400010 | KWAZULU-NATAL | GS | 8547 | 0 | N0GS00000000085470000 |
| TAL | 95 | 3284 | 11 | N0GS00000000328400011 | KWAZULU-NATAL | 65 | 8547 | 1 | N0GS00000000085470000 |
| TAL | GS GS | 3284 | 12 | N0GS00000000328400012 | KWAZULU-NATAL | 65 | 8547 | 2 | N0GS0000000085470000 |
| TAL | GS | 3284 | 13 | N0GS00000000328400013 | KWAZULU-NATAL | 65 | 8646 | 0 | N0GS00000000086460000 |
| TAL | 99 | 3285 | 1 | N0GS00000000328500001 | KWAZULU-NATAL | 65 | 8646 | 1 | N0GS00000000086460000 |
| TAL | 65 | 3285 | 2 | N0GS00000000328500002 | KWAZULU-NATAL | GS | 8648 | 0 | NOGS00000000086480000 |
| TAL | 99 | 3285 | 3 | N0GS00000000328500003 | KWAZULU-NATAL | GS | 8648 | 1 | N0GS00000000086480000 |
| TAL | GS GS | 3285 | 4 | N0GS00000000328500004 | KWAZULU-NATAL | GS | 8648 | 2 | N0GS00000000086480000 |
| TAL | GS GS | 3285 | 5 | N0GS00000000328500005 | KWAZULU-NATAL | GS | 8648 | c | N0GS00000000086480000 |
| TAL | 65 | 3285 | 9 | N0GS00000000328500006 | KWAZULU-NATAL | GS | 8648 | 4 | N0GS00000000086480000 |
| IAL | GS | 3285 | 7 | N0GS00000000328500007 | KWAZULU-NATAL | GS | 8648 | 2 | NOGS0000000086480000 |
| TAL | GS | 3285 | 0 | N0GS00000000328500008 | KWAZULU-NATAL | GS | 8648 | 9 | NOGS00000000086480000 |
| TAL | GS | 3285 | 6 | NOGS00000000328500009 | KWAZULU-NATAL | GS | 8648 | 7 | NOGS0000000086480000 |
| Z | gs | 3285 | 10 | N0GS00000000328500010 | KWAZULU-NATAL | GS | 8648 | - 00 | NOGS0000000086480000 |
| 4 | GS | 3291 | 000 | N0GS0000000329100008 | KWAZULU-NATAL | GS | 8773 | C | NOGS00000000087230000 |
| I | 35 | 4123 | | N0GS0000000022320000 | KWAZIIII-NATAI | 85 | 8875 | | NOGS000000008725000 |
| 1 4 | 3 | 7173 | 1 0 | NOGSOCOCOCOCOCOCOCOCOCOCOCOCOCOCOCOCOCOCO | KWAZIIII-NATAI | 3 | 9288 | | NOGSOCOCOCOCOSSESSOCO |
| 1 | 3 | 7123 | 7 8 | NOGSOCOCOCOCATESCOCOC | KWAZIIII-NATAI | 3 | V588 | 72 | NOGS000000000000000000000000000000000000 |
| I I | 5 5 | 4123 | | N0GS0000000412300003 | KWAZULU-IATAL | 55 | 8854 | 101 | NOGS0000000088540010 |
| 14 | S S | 4128 | | N0GS00000000112800001 | KWAZIIII-NATAI | 55 | 8958 | | NOGS000000000000000000000000000000000000 |
| 14 | FS | 1009 | 28 | | KWAZULU-NATAL | GS | 4794 | 25 | NOGS0000000047940002 |
| Į. | FS | 1009 | 29 | | KWAZULU-NATAL | GS | 4794 | 56 | NOGS0000000047940002 |
| TAL | FS | 1009 | 30 | | KWAZULU-NATAL | GS | 4794 | 33 | NOGS00000000047940003 |
| TAL | FS | 1009 | 31 | N0FS00000000100900031 | KWAZULU-NATAL | 65 | 4794 | 20 | N0GS00000000047940005 |
| TAL | FS | 1009 | 32 | N0FS00000000100900032 | KWAZULU-NATAL | 65 | 4794 | 51 | N0GS00000000047940005 |
| TAL | FS | 1009 | 33 | N0FS00000000100900033 | KWAZULU-NATAL | 65 | 4794 | 52 | N0GS00000000047940005 |
| TAL | FS | 1009 | 34 | N0FS00000000100900034 | KWAZULU-NATAL | 65 | 4794 | 53 | N0GS00000000047940005 |
| TAL | FS | 1009 | 32 | N0FS00000000100900035 | KWAZULU-NATAL | GS | 4794 | 61 | N0GS00000000047940006 |
| TAL | FS | 1009 | 36 | N0FS000000000100900036 | KWAZULU-NATAL | GS | 4794 | 62 | NOGS00000000047940006 |
| TAL | FS | 1009 | 37 | N0FS00000000100900037 | KWAZULU-NATAL | GS | 4226 | 1 | N0GS00000000042260000 |
| TAL | FS | 1009 | 38 | N0FS00000000100900038 | KWAZULU-NATAL | GS | 9214 | 5 | NOGS00000000092140000 |
| TAL | FS | 1009 | 39 | N0FS00000000100900039 | KWAZULU-NATAL | GS | 4128 | 42 | N0GS00000000041280004 |
| TAL | FS | 1009 | 40 | N0FS00000000100900040 | KWAZULU-NATAL | 65 | 4204 | 1 | NOGS00000000042040000 |
| TAL. | FS | 1009 | 41 | 7. | KWAZULU-NATAL | GS | 4204 | 8 | N0GS00000000042040000 |
| TAL | FS | 1009 | 42 | N0FS00000000100900042 | KWAZULU-NATAL | GS | 4226 | lo | O NOGS00000000042260000 |

| LPI CO | NOGS00000000 | NOGSOOOOO | NOGS000000000 | NOGS000000000 | NOGS000000000 | NOGS000000000 | NOGS000000000 | NOCTOBOOCOOO | MOCEOOOOOOOO | NOGSOGGGGGG | NOGSOOOOOO | NOGS00000000 | NOGS000000000 | NOGS000000000 | NOGS000000000 | N0GS000000000 | N0GS000000000 | NOGS000000000 | N0GS000000000 | NOGS000000000 | N0GS000000000 | NOGS000000000 | N0GS000000000 | NOGS0000000000 | NOGS000000000 | NOGSOOOOOOO | NOGS000000000 | NUGSUUUUU | NOGS00000000 | NOGSOOOOOO | NOGSOOOOOO | NOGSOOOOOOO | NOGS00000000 | NOGS00000000 | NOGS000000000 | NOGS000000000 | NOGS000000000 | N0GS000000000 | NOGS000000000 | NOGS000000000 | N0GS000000000 | N0GS000000000 | N0GS000000000 | N0GS000000000 | NOGS000000000 | NOGS000000000 | NOGS000000000 | NOGS000000000 | NOGS000000000 | N0GS00000001 | N0GS000000001 | N0GS000000001 |
|-----------------------------------|-------------------------|------------------|---------------|---------------|--------------------------|--------------------------|-------------------------|----------------|-------------------|----------------|-------------------------|---------------|---------------|------------------------|------------------------|--------------------------|---------------|---------------|---------------|---------------|---------------|-------------------------|---------------|----------------|---------------|-------------------------|---------------|---------------|------------------------|----------------|---------------|-------------------------|---------------|---------------|-------------------------|-------------------------|------------------------|--------------------------|---------------|---------------|---------------|--------------------------|---------------|---------------|-------------------------|---------------|---------------|---------------|-------------------------|---------------|---------------|--------------------------|
| PORTION NUMBER | m C | 0 | 2 | 7 | 5 | 9 | 7 | 0 0 | | | 2 | H | 2 | 8 | 4 | 0 | 3 | | 9 | | 0 | e l | 2 | | | | | 0 | I C | 2 2 | 6 4 | r La | 9 | 2 | 8 | 6 | 10 | 0 | 0 | 0 | 1 | 0 | T | 0 | 0 | 2 | 3 | ស | 24 | 0 | F | 0 |
| FARM NUMBER | 4226 | 4227 | 4237 | 4237 | 4237 | 4237 | 4237 | 425/ | 4238 | 1337 | 4334 | 4337 | 4337 | 4337 | 4337 | 4345 | 4345 | 4345 | 4345 | 4345 | 4346 | 4346 | 4346 | 4346 | 4346 | 4346 | 4346 | 4347 | 434/ | 74.54 | 4347 | 4347 | 4347 | 4347 | 4347 | 4347 | 4347 | 4455 | 4482 | 4664 | 4664 | 4711 | 4711 | 4745 | 4790 | 4794 | 4794 | 4794 | 4794 | 11566 | 11566 | 11573 |
| REGISTRATION DISTRICT | 65 | 50 | 65 | GS | 6.5 | GS | GS GS | S.D. | 65 | Sp Ve | S | GS | GS | GS | GS | GS | GS | GS | 68 | GS | GS | GS | GS | GS | GS | 65 | GS | 65 | S | 55 | 55 | S.S. | S9 | es es | GS | GS | GS | GS | GS | GS | GS | 65 | GS | GS | 65 | GS | 65 | 65 | 6.5 | GS | 65 | GS |
| PROVINCE | KWAZULU-NATAL | KWAZUIII-NATAI | KWAZULU-NATAL | KWAZULU-NATAL | KWAZULU-NATAL | KWAZULU-NATAL | KWAZULU-NATAL | NWAZOLO-NATAL | KWAZULU-NATAL | KWAZIIIILNATAI | KWAZULU-NATAL | KWAZULU-NATAL | KWAZULU-NATAL | KWAZULU-NATAL | KWAZULU-NATAL | KWAZULU-NATAL | KWAZULU-NATAL | KWAZULU-NATAL | KWAZULU-NATAL | KWAZULU-NATAL | KWAZULU-NATAL | KWAZULU-NATAL | KWAZULU-NATAL | KWAZULU-NATAL | KWAZULU-NATAL | KWAZULU-NATAL | KWAZULU-NATAL | KWAZULU-NAIAL | KWAZULU-NATAL | MAZOLO-INATAL | KWAZULU-NATAL | KWAZULU-NATAL | KWAZULU-NATAL | KWAZULU-NATAL | KWAZULU-NATAL | KWAZULU-NATAL | KWAZULU-NATAL | KWAZULU-NATAL | KWAZULU-NATAL | KWAZULU-NATAL | KWAZULU-NATAL | KWAZULU-NATAL | KWAZULU-NATAL | KWAZULU-NATAL | KWAZULU-NATAL | KWAZULU-NATAL | KWAZULU-NATAL | KWAZULU-NATAL | KWAZULU-NATAL | KWAZULU-NATAL | KWAZULU-NATAL | KWAZULU-NATAL |
| Ш | 43 NOFS0000000100900043 | 45 NOFSOOOOOOOOO | | L | 48 N0FS00000000100900048 | 49 N0FS00000001.00900049 | 50 N0FS0000000100900050 | 1 | Z NOFSOCIOUSOUS 2 | 1 | 55 NOFS0000000100900055 | ┺ | | 2 N0FS0000000112200002 | 3 N0FS0000000112200003 | 4 N0FS00000001.12.200004 | Ш | | | | _ | 15 N0FS0000000112200015 | _ | - | _ | 6 NUFSUUUUUUUU1389UUUU6 | | | 9 NOFS0000000138900009 | | _ | 28 NOFSOOOOOOO138900028 | | | 33 N0FS0000000138900033 | 34 N0FS0000000138900034 | 5 N0FS0000000138900035 | 36 N0FS00000000138900036 | | | | 43 N0FS00000000138900043 | | | 46 N0FS0000000138900046 | _ | _ | _ | 54 N0FS0000000138900054 | _ | | 60 N0FS00000000138900060 |
| PORTION NUMB | | 1001 | | 1009 | | | 1009 | | 1009 | | 1000 | | | 1122 | 1122 | 1122 | 1122 | 1122 | 1122 | | 1122 | | 1389 | 1389 | 1389 | 1389 | 1389 | 1389 | | | | 1389 | | 1389 | | | | | 1389 | | | 1389 | | | 1389 | | | | | | | 1389 |
| REGISTRATION DISTRICT FARM NUMBER | E S | 2 2 | S S | FS | FS | FS | S 12 | 13 | 2 2 | 2 2 | 2 82 | FS | FS | FS | FS | FS | FS | FS | FS | FS | FS | FS | FS | FS | FS | 2 5 | FS | 2 1 | ٠ د ا | 2 2 | 2 2 | ES | ES | 15 | FS | FS | FS | FS | FS | FS | FS | FS | FS | FS | FS | FS | FS | FS | FS | FS | FS | FS |
| т | KWAZULU-NATAL | KWAZULI-NATAI | KWAZULU-NATAL | KWAZULU-NATAL | KWAZULU-NATAL | KWAZULU-NATAL | KWAZULU-NATAL | NWAZULU-INATAL | KWAZULU-NATAL | KWAZULU-NATAI | KWAZULU-NATAL | KWAZULU-NATAL | KWAZULU-NATAL | KWAZULU-NATAL | KWAZULU-NATAL | KWAZULU-NATAL | KWAZULU-NATAL | KWAZULU-NATAL | KWAZULU-NATAL | KWAZULU-NATAL | KWAZULU-NATAL | KWAZULU-NATAL | KWAZULU-NATAL | KWAZULU-NATAL | KWAZULU-NATAL | KWAZULU-NAIAL | KWAZULU-NATAL | KWAZULU-NATAL | KWAZULU-NATAL | VWAZOLO-IVALAL | KWAZULU-NATAL | KWAZULU-NATAL | KWAZULU-NATAL | KWAZULU-NATAL | KWAZULU-NATAL | KWAZULU-NATAL | KWAZULU-NATAL | KWAZULU-NATAL | KWAZULU-NATAL | KWAZULU-NATAL | KWAZULU-NATAL | KWAZULU-NATAL | KWAZULU-NATAL | KWAZULU-NATAL | KWAZULU-NATAL | KWAZULU-NATAL | KWAZULU-NATAL | KWAZULU-NATAL | KWAZULU-NATAL | KWAZULU-NATAL | KWAZULU-NATAL | KWAZULU-NATAL |

| TION DISTRICT | FARM NUMBER | PORTION NUMBER | LPICODE | PROVINCE | REGISTRATION DISTRICT | FARM NUMBER | PORTION NUMBER |
|---------------|-------------|----------------|---|---------------------|-----------------------|-------------|--|
| FS | 1389 | | N0FS00000000138900061 | KWAZULU-NATAL | GS | 11587 | O NOGSOO(|
| FS | 1389 | 62 | N0FS00000000138900062 | KWAZULU-NATAL | 65 | 11587 | 1 N0GS0000001158700001 |
| FS | 1389 | 63 | N0FS00000000138900063 | KWAZULU-NATAL | 65 | 11587 | 2 N0GS0000001158700002 |
| FS | 1389 | 64 | N0FS00000000138900064 | KWAZULU-NATAL | 65 | 11587 | 3 N0GS0000001158700003 |
| FS | 1389 | 59 | N0FS00000000138900065 | KWAZULU-NATAL | 65 | 11587 | 4 N0GS0000001158700004 |
| FS | 1389 | 99 | N0FS00000000138900066 | KWAZULU-NATAL | GS | 11591 | 0 NOGS0000001159100000 |
| FS | 1389 | 29 | N0FS00000000138900067 | KWAZULU-NATAL | GS | 11635 | 0 NOGS000000116350000 |
| FS | 1389 | 89 | N0FS00000000138900068 | KWAZULU-NATAL | GS | 11636 | 0 NGSS000000116360000 |
| FS | 1389 | 69 | NOFS00000000138900069 | KWAZULU-NATAL | GS | 11637 | 0 N0GS0000001163700000 |
| FS | 1389 | 71 | N0FS00000000138900071 | KWAZULU-NATAL | GS | 11638 | 0 NOGS0000001163800000 |
| FS | 1389 | 72 | N0FS00000000138900072 | KWAZULU-NATAL | GS | 11639 | 0 N0GS0000001163900000 |
| FS | 1389 | 73 | N0FS00000000138900073 | KWAZULU-NATAL | GS | 11640 | 0 N0GS0000001164000000 |
| FS | 1389 | 74 | N0FS00000000138900074 | KWAZULU-NATAL | GS | 11661 | 0 NOGS0000001166100000 |
| FS | 1389 | 75 | N0FS00000000138900075 | KWAZULU-NATAL | GS | 11662 | 0 NOGS0000001166200000 |
| FS | 1389 | 9/ | N0FS00000000138900076 | KWAZULU-NATAL | GS | 11663 | 0 NOGS0000001166300000 |
| FS | 2168 | 23 | N0FS00000000216800023 | KWAZULU-NATAL | GS | 11664 | 0 N0GS0000001166400000 |
| FS | 2168 | 24 | N0FS00000000216800024 | KWAZULU-NATAL | GS | 11680 | 0 N0GS0000001168000000 |
| FS | 2168 | 79 | N0FS00000000216800026 | KWAZULU-NATAL | GS | 11746 | 0 N0GS0000001174600000 |
| FS | 2168 | 27 | N0FS00000000216800027 | KWAZULU-NATAL | 65 | 11748 | 0 N0GS0000001174800000 |
| FS | 2168 | 28 | N0FS000000000216800028 | KWAZULU-NATAL | 65 | 11748 | 2 N0GS0000001174800002 |
| FS | 2168 | 53 | N0FS00000000216800029 | KWAZULU-NATAL | 65 | 11774 | 0 N0GS0000001177400000 |
| FS | 2168 | 30 | N0FS00000000216800030 | KWAZULU-NATAL | 65 | 11775 | 0 N0GS000000117750000 |
| FS | 2168 | 31 | N0FS00000000216800031 | KWAZULU-NATAL | 65 | 11786 | 0 N0GS000000117860000 |
| FS | 2168 | 33 | N0FS00000000216800033 | KWAZULU-NATAL | 65 | 11786 | 1 N0GS0000001178600001 |
| FS | 2168 | 34 | N0FS00000000216800034 | KWAZULU-NATAL | 65 | 11787 | 0 N0GS0000001178700000 |
| FS | 2168 | 35 | N0FS00000000216800035 | KWAZULU-NATAL | 65 | 11787 | 1 N0GS0000001178700001 |
| FS | 2168 | 36 | N0FS00000000216800036 | KWAZULU-NATAL | 65 | 11787 | 2 N0GS0000001178700002 |
| FS | 2168 | 37 | N0FS00000000016800037 | KWAZULU-NATAL | GS | 11787 | 3 N0GS0000001178700003 |
| FS | 2168 | 38 | N0FS00000000216800038 | KWAZULU-NATAL | 65 | 11787 | 4 N0GS0000001178700004 |
| FS | 2168 | 39 | N0FS00000000216800039 | KWAZULU-NATAL | 65 | 11787 | 5 N0GS0000001178700005 |
| FS | 2168 | 40 | N0FS00000000216800040 | KWAZULU-NATAL | GS | 11788 | 0 N0GS0000001178800000 |
| FS | 2168 | 41 | NOFS000000000216800041 | KWAZULU-NATAL | GS | 4794 | 63 N0GS0000000479400063 |
| FS | 2168 | 42 | N0FS00000000216800042 | KWAZULU-NATAL | GS | 4794 | 76 N0GS0000000479400076 |
| FS | 2168 | 43 | N0FS00000000216800043 | KWAZULU-NATAL | GS | 4933 | 0 N0GS0000000493300000 |
| FS | 2168 | 44 | N0FS00000000216800044 | KWAZULU-NATAL | GS | 4935 | 3 N0GS0000000493500003 |
| FS | 2168 | 45 | N0FS00000000216800045 | KWAZULU-NATAL | GS | 4935 | 4 N0GS0000000493500004 |
| FS | 2168 | 46 | N0FS00000000216800046 | KWAZULU-NATAL | GS | 4935 | 6 N0GS0000000493500006 |
| FS | 2168 | 48 | N0FS00000000216800048 | KWAZULU-NATAL | GS | 4935 | |
| FS | 2168 | 49 | N0FS00000000216800049 | KWAZULU-NATAL | GS | 4935 | 8 N0GS0000000493500008 |
| FS | 2168 | 20 | NOF500000000216800050 | KWAZULU-NATAL | GS | 4935 | |
| 2 1 | 2168 | 51 | NOF500000000116800051 | KWAZULU-NATAL | GS. | 4935 | 10 NUGS000000000493500010 |
| 73 | 2160 | 35 | NOFSOCIONOCATESCOCES | NWAZOLO-INATAL | 93 | 4932 | 15 NOCSOOOOOOOOOOO |
| 2 2 | 2100 | 22 | Norrobooogaacaa | WWAZOLO-INTAL | 693 | 2004 | - |
| 2 5 | 2168 | 40 1 | NUFSUCUCUCUUZIE800054 | KWAZULU-NATAL | 65 | 4936 | I NUGSOOOOOOOOOOOOOOOOOOOOOOOOOOOOOOOOOOOO |
| 2 5 | 2108 | 55 | NOF SOUDOUGUEZIBRUUSS | NWAZULU-INATAL | 55 | 4936 | _ |
| 2 5 | 2108 | 90 00 | NOF SOCIOCOS SALES CONTROLLS OF | NWAZULU-INATAL | 65 | 4936 | |
| 2 5 | 2168 | 80 2 | NUFSOCOODS 10800058 | KWAZULU-INATAL | 65 | 4936 | _ |
| 2 5 | 2168 | 59 | NUFSUCUCUCUZIESUUSS | KWAZULU-NATAL | 65 | 4967 | U NUGSOUUUUUUU498/UUUU |
| 2 | 7168 | 90 | NUFSUCIONOU STERNOOD | KWAZULU-NAIAL | 65 | 496/ | 1 NUGSOUUUUUU496/UUUI |
| FS | 2168 | 62 | N0FS00000000216800062 | KWAZULU-NATAL | GS | 4976 | _ |
| FS | 2168 | 9 | N0FS000000000116800065 | KWAZULU-NATAL | GS | 4976 | _ |
| FS | 2168 | 99 | NOFS00000000216800066 | KWAZULU-NATAL | 65 | 4976 | 50 N0GS0000000497600050 |
| F. C. | 2168 | /9 | NOFS00000000216800067 | KWAZULU-NATAL | 65 | 49/6 | 1 NGSS000000000497800051 |
| 2 2 | 2168 | 69 | NOFS00000000216800069 | KWAZULU-NATAL | 65 | 4977 | 8 NGSS00000000497700001 |
| 2 | 7.7 | } | 101 30000000000000000000000000000000000 | I WANTED TO THE THE | 3 | | Toosas Cottononononon In |

| PROVINCE | REGISTRATION DISTRICT FARM NUMBER | FARM NUMBER PORTION NUMBER | Ш | PROVINCE | REGISTRATION DISTRICT | FARM NUMBER P | PORTION NUMBER | LPI CODE |
|----------------|-----------------------------------|----------------------------|---|----------------|-----------------------|---------------|----------------|-------------------|
| KWAZULU-NATAL | | | | KWAZULU-NATAL | GS | 4977 | | N0GS0000000000497 |
| KWAZULU-NATAL | | 2168 | 7. | KWAZULU-NAIAL | 65 | 7/64 | | NOGS00000000049, |
| KWAZULU-NATAL | 2 5 | | 2 NUFSUUUUUUUUZIB8UUU72 | KWAZULU-NATAL | 65 | 7/64 | 74 | NOGS00000000049, |
| KWAZULU-INATAL | 2 5 | | | KWAZULU-INATAL | 55 | 7/64 | _ | NOC5000000000497 |
| KWAZULU-NATAL | 5 3 | | | KWAZULU-NATAI | 55 | 4977 | | NOGS000000000497 |
| KWAZULU-NATAL | | | ┸ | KWAZUIU-NATAI | 55 | 5016 |) - | N0GS000000000501 |
| KWAZULU-NATAL | | 2168 77 | | KWAZULU-NATAL | GS GS | 5026 | | N0GS000000000502 |
| KWAZULU-NATAL | FS | 2168 78 | 8 N0FS00000000216800078 | KWAZULU-NATAL | GS | 2056 | 2 | NOGS000000000502 |
| KWAZULU-NATAL | FS | 2168 80 | Ш | KWAZULU-NATAL | GS | 2056 | 3 | NOGS00000000502 |
| KWAZULU-NATAL | FS | 2168 8 | 1 N0FS00000000216800081 | KWAZULU-NATAL | GS | 2026 | 5 | NOGS000000000502 |
| KWAZULU-NATAL | FS | 2177 | 4 N0FS00000000217700004 | KWAZULU-NATAL | GS | 5026 | 9 | NOGS00000000050X |
| KWAZULU-NATAL | FS | 7 | 5 N0FS00000000217700005 | KWAZULU-NATAL | GS | 2056 | 7 | NOGS000000000502 |
| KWAZULU-NATAL | FS | 2177 | 6 N0FS00000000217700006 | KWAZULU-NATAL | GS | 2056 | 8 | NOGS0000000050X |
| KWAZULU-NATAL | FS | 2177 | 7 N0FS00000000217700007 | KWAZULU-NATAL | GS | 2026 | | N0GS000000000502 |
| KWAZULU-NATAL | FS | 7 | _ | KWAZULU-NATAL | GS | 5026 | _ | NOGS000000000502 |
| KWAZULU-NATAL | FS | | _ | KWAZULU-NATAL | GS | 2026 | _ | NOGS000000000502 |
| KWAZULU-NATAL | FS | 2177 13 | | KWAZULU-NATAL | GS | 2026 | 13 | N0GS000000000502 |
| KWAZULU-NATAL | FS | 7 | _ | KWAZULU-NATAL | GS | 2026 | | NOGS000000000502 |
| KWAZULU-NATAL | | 2177 15 | | KWAZULU-NATAL | GS | 2026 | 15 | NOGS0000000000502 |
| KWAZULU-NATAL | | 7 | | KWAZULU-NATAL | GS | 2026 | _ | NOGS000000000502 |
| KWAZULU-NATAL | | 7 | - 1 | KWAZULU-NATAL | 65 | 5026 | | NOGS000000000502 |
| KWAZULU-NATAL | | 77 | _ | KWAZULU-NATAL | GS | 2056 | 19 | N0GS000000000502 |
| KWAZULU-NATAL | FS | 7 | | KWAZULU-NATAL | GS | 2056 | - | NOGS000000000502 |
| KWAZULU-NATAL | FS | 2177 25 | | KWAZULU-NATAL | GS | 2026 | 21 | NOGS000000000502 |
| KWAZULU-NATAL | | 7 | | KWAZULU-NATAL | GS | 2026 | _ | N0GS000000000502 |
| KWAZULU-NATAL | | 2177 27 | 7 N0FS00000000217700027 | KWAZULU-NATAL | GS | 2026 | 24 | NOGS000000000502 |
| KWAZULU-NATAL | | 2177 29 | | KWAZULU-NATAL | 65 | 5026 | _ | NOGS0000000000502 |
| KWAZULU-NATAL | FS | | | KWAZULU-NATAL | 65 | 5026 | _ | NOGS000000000505 |
| KWAZULU-NATAL | FS | | | KWAZULU-NATAL | GS | 5026 | | NOGS000000000202 |
| KWAZULU-NATAL | FS | 7 | Ц | KWAZULU-NATAL | GS | 5026 | _ | N0GS000000000502 |
| KWAZULU-NATAL | 2 | | _ | KWAZULU-NATAL | 65 | 2026 | | NOGRODODODORO |
| KWAZULU-NATAL | FS | 2177 50 | _ | KWAZULU-NATAL | GS | 5026 | _ | N0GS00000000050 |
| KWAZULU-NATAL | 2 5 | | | KWAZULU-NAIAL | ود | 2079 | | NOGSOOOOOOOOSO |
| KWAZULU-NATAL | 2 5 | 25 //17 | NOFSUGUOUGUST / / / / / / / / / / / / / / / / / / / | KWAZULU-NATAL | 65 | 2076 | 34 | MOCEOGOGOGOGO |
| NWAZULU-NATAL | 2 2 | | | NWAZOLO-INATAL | 25 | 30706 | | NOGS00000000000 |
| NWAZULU-NATAL | 2 2 | 27172 | | NWAZOLO-INATAL | 30 | 9706 | | NOCEOGOGOGOGO |
| KWAZULU-NATAL | 2 2 | | 55 NOFSOOOOOO217700056 | KWAZULI-NATAI | 55 | 9206 | 49 | NOGSOOOOOOOOSON |
| KWAZULU-NATAL | FS | | | KWAZULU-NATAL | GS GS | 5026 | | N0GS000000050X |
| KWAZULU-NATAL | FS | | | KWAZULU-NATAL | GS | 5026 | - | NOGS000000000502 |
| KWAZULU-NATAL | FS | 2177 63 | 3 N0FS00000000217700063 | KWAZULU-NATAL | GS | 5026 | 52 | NOGS00000000502 |
| KWAZULU-NATAL | FS | 2177 65 | S N0FS00000000217700065 | KWAZULU-NATAL | 65 | 2036 | 23 | NOGS000000000502 |
| KWAZULU-NATAL | FS | 2177 6 | 66 N0FS00000000217700066 | KWAZULU-NATAL | GS | 2026 | | NOGS000000000502 |
| KWAZULU-NATAL | FS | | | KWAZULU-NATAL | GS | 2026 | | NOGS000000000502 |
| KWAZULU-NATAL | FS | | _ | KWAZULU-NATAL | 65 | 2026 | _ | NOGS000000000502 |
| KWAZULU-NATAL | FS | | ┙ | KWAZULU-NATAL | 65 | 2026 | | NOGS000000000502 |
| KWAZULU-NATAL | FS | | | KWAZULU-NATAL | 65 | 2026 | | NOGS000000000502 |
| KWAZULU-NATAL | FS | 5078 | 10 N0FS00000000507800010 | KWAZULU-NATAL | GS | 5026 | | N0GS00000000050 |
| KWAZULU-NATAL | FS | 5128 | 0 N0FS00000000512800000 | KWAZULU-NATAL | GS | 5026 | | N0GS000000000502 |
| KWAZULU-NATAL | FS | 5128 | 1 N0FS0000000512800001 | KWAZULU-NATAL | GS | 5026 | _ | NoGS000000000502 |
| KWAZULU-NATAL | FS | 5128 | NOF500000000512800003 | KWAZULU-NATAL | 65 | 5026 | 64 | NOGS000000000502 |
| KWAZULU-NATAL | | 5128 | 4 NOFS00000000512800004 | KWAZULU-NATAL | 65 | 5049 | n 7 | NOGS000000000502 |
| KWAZULU-NATAL | | 5211 | 0 NOFS00000000521100000 | KWAZULU-NATAL | GS | 5049 | 7 | NOGS0000000000502 |
| KWAZULU-NATAL | | 5212 | NOFS00000000521200000 | KWAZULU-NATAL | - CS | 5049 | <u> </u> | N0GS0000000000502 |

| WESTGOODGOEST STOROGY WAZZULLAMIA CS CS CS CS WAZZULLAMIA CS CS CS WAZZUCONOCOS STOROGY CWAZZULLAMIA CS CS WAZZULLAMIA CS CS CS WWAZULLAMIA CS CS CS | ABER | IPI CODE | PROVINCE | REGISTRATION DISTRICT | FARM NUMBER | PORTION NUMBER | Thicode |
|---|------|------------------------|---------------|-----------------------|-------------|----------------|-----------------------------|
| NNESCORDODOS STANDOOD KWAZULI-MATAL GS SGR Z.298 D NNESCORDODOS STANDOOD KWAZULI-MATAL GS S.298 D D NNESCORDOODOS STANDOOD KWAZULI-MATAL GS S.298 D D NNESCORDOODOS STANDOODOS STANDOOD KWAZULI-MATAL GS S.298 D D NNESCORDOODOS STANDOODOS ST | 1 | N0FS00000000521200001 | KWAZULU-NATAL | SS | 2087 | 0 | NOGSOOC |
| WHYSTORODOROSESTSTORODOROS WANZILLI-MATAL GS SS97 SS97 | 0 | N0FS00000000531300000 | KWAZULU-NATAL | 95 | 5087 | 1 | N0GS00000000508700001 |
| MINESDODODOS SERVIZIOLI HANTAL GS 5299 O MINESDODODOSOS SERVIZIONOS SERVIZIOLI HANTAL GS 5299 O MINESDODODOSOS SERVIZIONOS CONTRACTILI HANTAL GS 5299 O MINESDODODOSOS SERVIZIONOS CONTRACTILI HANTAL GS 5299 O MINESDODOCOS SERVIZIONOS CONTRACTILI HANTAL GS 905 O MINESDODOCOS CONTRACTILI HANTAL GS 905 O MINESDODOCOS CONTRACTILI HANTAL GS 905 O MINESDODOCOCOS CONTRACTILI HANTAL GS 905 <th< td=""><td>1</td><td>N0FS00000000531300001</td><td>KWAZULU-NATAL</td><td>68</td><td>5087</td><td>2</td><td>NOGS00000000508700002</td></th<> | 1 | N0FS00000000531300001 | KWAZULU-NATAL | 68 | 5087 | 2 | NOGS00000000508700002 |
| WINSZOLOGOS SEGODOD KWAZULI-MATAL GS 5.249 O WINSZOLOGOGOS SEGODOD KWAZULI-MATAL GS S928 D MEYSOCOGOGOS SEGODOD KWAZULI-MATAL GS S921 I MEYSOCOGOGOGOS SEGODODO KWAZULI-MATAL GS | 2 | N0FS00000000531300002 | KWAZULU-NATAL | 68 | 5190 | | NOGS00000000519000000 |
| WIRSQUODODOSSESSODOD KWAZULIH-MATALL GGS 9921 18 WIRSQUODODOSSESSODODO KWAZULIH-MATALL GGS 9061 18 WIRSQUODOSSESSODODO KWAZULIH-MATALL GGS 9061 18 WIRSQUODOSOSSESSODODO KWAZULIH-MATALL GGS 9061 18 WIRSSCOODOSOSSESSODODO KWAZULIH-MATALL GGS 9061 18 WIRSSCOODOSOSSESSODODO | 3 | N0FS00000000531300003 | KWAZULU-NATAL | 95 | 5249 | 0 | NOGS00000000524900000 |
| MICKSDODODOSSESSODOD KWAZULU-MATAL GS 4977 16 MICKSDODODOSSESSODOD KWAZULU-MATAL GS 9651 2 MICKSDODODOSSESSODOD KWAZULU-MATAL GS 9651 3 MICKSDODODOSSESSODOD KWAZULU-MATAL GS 9651 3 MICKSDODODOSSESSODOD KWAZULU-MATAL GS 9651 3 MICKSDODOSOSSESSODOD KWAZULU-MATAL GS 9651 3 MICKSDODOSOSSESSODOD KWAZULU-MATAL GS 9651 3 MICKSDODOSOSSESSODOD KWAZULU-MATAL GS 9122 3 MICKSDODOSOSSESSODOD KWAZULU-MATAL GS 9122 3 MICKSDODOSOSSESSODOD KWAZULU-MATAL GS 9122 3 MICKSDODOSOSSESSESSODOD KWAZULU-MATAL GS | 0 | N0FS00000000532900000 | KWAZULU-NATAL | GS | 5249 | 1 | N0GS00000000524900001 |
| WINTSQUODODOSSESSODOD KWAZULU-MATAL GG 9961 DG WINTSQUODOSSESSODOD KWAZULU-MATAL GG 9961 DG WINTSQUODOSSESSESSODOD KWAZULU-MATAL GG 9961 DG WINTSQUODOSSESSESSODOD KWAZULU-MATAL GG 9962 DG WINTSQUODOSSESSESSODOD KWAZULU-MATAL GG 9962 DG WINTSQUODOSSESSESSODOD KWAZULU-MATAL GG 9962 DG WINTSQUODOSSESSESSODOD KWAZULU-MATAL G | ٥ | N0FS00000000534500000 | KWAZULU-NATAL | GS | 4977 | 16 | |
| MORSODODOODS 53,2000000 RWAZULU HAMTAL GS 906.1 DG MORSODODOODS 53,2000000 RWAZULU HAMTAL GS 906.1 DG MORSODODOODS 51,2000000 RWAZULU HAMTAL GS 906.1 DG MORSODODOODS 51,2000000 RWAZULU HAMTAL GS 906.1 DG MORSODOODOOS 51,2000000 RWAZULU HAMTAL GS 906.1 DG MORSODOODOOS 51,2000000 RWAZULU HAMTAL GS 906.1 DG MORSODOODOOS 52,2000000 RWAZULU HAMTAL GS 906.1 DG MORSODOODOOS 52,2000000 RWAZULU HAMTAL GS 907.2 DG MORSODOO | Ŧ | N0FS00000000534500001 | KWAZULU-NATAL | GS | 11185 | | _ |
| NORSODOROGOS 543000020 KWAZULU HAMTAL GS 9063 1 NORSODOROGOS 543000020 KWAZULU HAMTAL GS 9063 3 NORSODOROGOS 543000020 KWAZULU HAMTAL GS 9063 3 NORSODOROGOS 5413000020 KWAZULU HAMTAL GS 9063 3 NORSODOROGOS 5413000020 KWAZULU HAMTAL GS 9061 S NORSODOROGOS 5413000020 KWAZULU HAMTAL GS 9062 S NORSODOROGOS 542000020 KWAZULU HAMTAL GS 9062 S NORSODOROGOS 542000020 KWAZULU HAMTAL GS 9062 S NORSODOROGOS 542000020 KWAZULU HAMTAL GS 9072 N NORSODOROGOS 542000020 KWAZULU HAMTAL GS 9073 N NORSODOROGOS 542000020 K | 0 | N0FS00000000535300000 | KWAZULU-NATAL | GS | 8978 | | |
| MOSTO000005552000000 WWAZULU-MATAL GS 9061 21 22 23 24 24 24 24 24 24 | 0 | N0FS00000000535900000 | KWAZULU-NATAL | GS | 9061 | | _ |
| MNFSQD000000554300000 KWAZULU-MATAL GS 9661 37 NNFSQD0000005543300000 KWAZULU-MATAL GS 9661 36 NNFSQD000000554300000 KWAZULU-MATAL GS 9671 6 NNFSQD000000554300000 KWAZULU-MATAL GS 9672 1 NNFSQD000000554300000 KWAZULU-MATAL GS 9673 1 NNFSQD000000554300000 KWAZULU-MATAL GS 9672 1 NNFSQD000000554300000 KWAZULU-MATAL GS 9673 1 NNFSQD000000554300000 KWAZULU-MATAL GS 9122 2 NNFSQD000000554300000 KWAZULU-MATAL GS 9122 1 NNFSQD000000554300000 KWAZULU-MATAL GS 9125 0 NNFSQD000000554300000 KWAZULU-MATAL GS 9124 0 NNFSQD000000554300000 KWAZULU-MATAL GS 9124 0 NNFSQD000000555400000 KWAZULU-MATAL GS 9124 0 NNFSQD00000555400000 KWAZULU-MATAL G | ₹ | N0FS0000000535900001 | KWAZULU-NATAL | GS | 9061 | 1 | N0GS0000000000006100001 |
| MNFS00000000543300003 KWAZULU-MATAL GS 9061 33 MNFS00000000543300003 KWAZULU-MATAL GS 9073 I NNFS0000000564300003 KWAZULU-MATAL GS 9073 I NNFS0000000564200003 KWAZULU-MATAL GS 9172 I NNFS0000000564000003 KWAZULU-MATAL GS 9172 I NNFS0000000564000003 KWAZULU-MATAL GS 9174 I NNFS00000000564000003 KWAZULU-MATAL GS 9174 A NNFS000000005654000003 KWAZULU-MATAL GS 9174 A NNFS000000005656000003 KWAZULU-MATAL GS 9174 A NNFS000000005656000003 KWAZULU-MATAL GS | 0 | N0FS00000000541300000 | KWAZULU-NATAL | GS | 9061 | 2 | N0GS0000000000006100002 |
| WHYZOLLU-MATAL GS 906.1 A WHYZOLLU-MATAL GS 906.1 A WHYZOLLU-MATAL GS 907.2 D WHYSOLLU-MATAL GS 907.2 D NHYSOLLU-MATAL GS 907.2 D NHYSOLLU-MATAL GS 907.2 D NHYSOLLU-MATAL GS 907.2 D NHYSOLODODOSESSORODO KWAZULL-MATAL GS 907.4 D NHYSOLODODOSESSORODO KWAZULL-MATAL GS 907.4 D NHYSOLODODOSESSORODO KWAZULL-MATAL GS 907.4 D | 2 | N0FS00000000541300002 | KWAZULU-NATAL | GS | 9061 | 3 | NOGS0000000000000100003 |
| NNFSQD00000554300001 KWAZULL-MATAI GS 9061 B NNFSQD00000543200001 KWAZULL-MATAI GS 9073 D NNFSQD00000545300002 KWAZULL-MATAI GS 9073 D NNFSQD00000545300003 KWAZULL-MATAI GS 9122 D NNFSQD00000545800001 KWAZULL-MATAI GS 9122 D NNFSQD0000054800001 KWAZULL-MATAI GS 9122 D NNFSQD00000554800001 KWAZULL-MATAI GS 9122 D NNFSQD00000554800001 KWAZULL-MATAI GS 9122 D NNFSQD0000055490001 KWAZULL-MATAI GS 9124 D NNFSQD00000555400001 KWAZULL-MATAI GS 9214 D NNFSQD00000555400001 KWAZULL-MATAI GS 9214 D NNFSQD00000555400001 KWAZULL-MATAI GS 9214 D NNFSQD000000555400001 KWAZULL-MATAI GS 9214 D NNFSQD000000555400001 KWAZULL-MATAI GS < | 3 | N0FS00000000541300003 | KWAZULU-NATAL | SĐ | 9061 | 4 | |
| NOFSCODODODS SEZODOD KNAZULL-MATAL GS 905.1 G NOFSCODODODS SEZODOD KNAZULL-MATAL GS 902.7 1 NOFSCODODODS SEZODOD KNAZULL-MATAL GS 912.2 1 NOFSCODODODS SEZODOD KNAZULL-MATAL GS 912.2 1 NOFSCODODOS SEZODOD KNAZULL-MATAL GS 912.2 2 NOFSCODODOS SEZODODO KNAZULL-MATAL GS 912.4 3 NOFSCODODOS SEZODODO KNAZULL-MATAL GS 912.4 3 NOFSCODODOS SEZODODO KNAZULL-MATAL GS 912.4 4 NOFSCODODOS SEZODODO KNAZULL-MATAL GS 912.4 4 NOFSCODODOS SEZODODO KNAZULL-MATAL GS 912.4 4 NOFSCODODOS SEZODODO KNAZULL-MATAL GS <td>4</td> <td>N0FS00000000541300004</td> <td>KWAZULU-NATAL</td> <td>SĐ</td> <td>9061</td> <td>2</td> <td>NOGS000000000000100005</td> | 4 | N0FS00000000541300004 | KWAZULU-NATAL | SĐ | 9061 | 2 | NOGS000000000000100005 |
| NNFSCOODOOGS 4SDOOGS KWAZULU-MATAL GS 9075 1 NNFSCOODOOGS 4SDOOGS KWAZULU-MATAL GS 9122 0 NNFSCOODOOGS 4SBOOGS KWAZULU-MATAL GS 9122 1 NNFSCOODOOGS 4SBOOGS KWAZULU-MATAL GS 9122 2 NNFSCOODOOGS 4SBOOGS KWAZULU-MATAL GS 9122 2 NNFSCOODOOGS 5SBOOGS KWAZULU-MATAL GS 9122 2 NNFSCOODOOGS 5SBOOGS KWAZULU-MATAL GS 9124 D NNFSCOODOOGS 5SBOOGS KWAZULU-MATAL GS 9124 D NNFSCOODOOGS 5SBOOGS KWAZULU-MATAL GS 9124 D NNFSCOODOOGS 5SGOOGS KWAZULU-MATAL GS < | 0 | N0FS00000000545200000 | KWAZULU-NATAL | SD | 9061 | 9 | NOGS00000000000000061000006 |
| NOFSCOROCOODS_SEROCOS KWAZULU-MATAI GS 9087 O NOFSCOROCOODS_SEROCOS KWAZULU-MATAI GS 9122 1 NOFSCOROCOODS_SEROCOS KWAZULU-MATAI GS 9124 0 NOFSCOROCOODS_SEROCOS KWAZULU-MATAI GS< | Ŧ | N0FS00000000545200001 | KWAZULU-NATAL | gg | 9075 | 1 | N0GS000000000007500001 |
| NOFSODODODOS 45,200003 KWAZULU-MATAL GS 9122 1 NOFSODODODOS 45,200003 KWAZULU-MATAL GS 9122 1 NOFSODODODOS 55,0400003 KWAZULU-MATAL GS 9122 3 NOFSODODODOS 55,0400003 KWAZULU-MATAL GS 9124 0 NOFSODODODOS 55,0400001 KWAZULU-MATAL GS 9124 1 NOFSODODODOS 55,0400000 KWAZULU-MATAL GS 9124 4 NOFSODODODOS 55,0400000 KWAZULU- | 2 | N0FS00000000545200002 | KWAZULU-NATAL | gs | 7806 | 0 | N0GS00000000908700000 |
| NOFSODODODOS 498000010 KWAZULU-NATAL GS 9122 2 NOFSODODODOS 498000010 KWAZULU-NATAL GS 9122 3 NOFSODODODOS 598000003 KWAZULU-NATAL GS 9122 3 NOFSODODODOS 550400000 KWAZULU-NATAL GS 9124 0 NOFSODODODOS 550400000 KWAZULU-NATAL | 3 | N0FS00000000545200003 | KWAZULU-NATAL | 65 | 9122 | 0 | NOGS00000000012200000 |
| NOFSCODODOOGS49800001 KWAZULU-MATAL GS 9122 3 NOFSCODOOGOS49800002 KWAZULU-MATAL GS 9125 9 NOFSCODOOGOS49800000 KWAZULU-MATAL GS 9126 0 NOFSCODOOGOS49800000 KWAZULU-MATAL GS 9214 0 NOFSCODOOGOS5SOSOO000 KWAZULU-MATAL GS 9214 1 NOFSCODOOGOS5SOSOO001 KWAZULU-MATAL GS 9214 1 NOFSCODOOGOS5SOSOO000 KWAZULU-MATAL GS 9214 1 NOFSCODOOGOS5SOSOOO00 KWAZULU-MATAL GS 9214 4 NOFSCODOOGOS5SOSOOOO KWAZULU-MATAL GS 9214 4 NOFSCOOOGOOS5SOOOOOO KWAZULU-MATAL GS 9214 4 NOFSCOOOGOOS5SOOOOOO KWAZULU-MATAL GS 9214 4 NOFSCOOOCOOS5SOOOOO KWAZULU-MATAL GS 9320 9320 NOFSCOOOCOOS5SOOOOO KWAZULU-MATAL GS 9320 9320 NOFSCOOOCOOS5SSOOOOO KWAZULU-MATAL GS | 0 | N0FS00000000549800000 | KWAZULU-NATAL | 65 | 9122 | T | N0GS00000000012200001 |
| NOFSCODODOOGS549800002 KWAZULU-MATAI GS 9122 3 NOFSCODOOGOSS549800003 KWAZULU-MATAI GS 9207 0 NOFSCOOCOOGOSSCAGOOOO KWAZULU-MATAI GS 9207 0 NOFSCOOCOOGOSSCAGOOOO KWAZULU-MATAI GS 9214 0 NOFSCOOCOOGSSCAGOOOO KWAZULU-MATAI GS 9214 1 NOFSCOOCOOGSSCATOOOO KWAZULU-MATAI GS 9214 1 NOFSCOOCOOGSSCATOOOO KWAZULU-MATAI GS 9320 3 NOFSCOOCOOGSSCATOOOO KWAZULU-MATAI GS 9320 3 NOFSCOOCOOCOSSSCACOOOO KWAZULU-MATAI GS 9320 3 NOFSCOOCOOCOSSSCACOOOO KWAZULU-MATAI GS | 1 | N0FS00000000549800001 | KWAZULU-NATAL | 59 | 9122 | 2 | NOGS00000000012200002 |
| NOFSCOODOODS 5482000003 KWAZULU-NATAL GS 9155 O NOFSCOODOODS 5482000000 KWAZULU-NATAL GS 9207 O NOFSCOODOODS 550200001 KWAZULU-NATAL GS 9214 1 NOFSCOODOODS 550200000 KWAZULU-NATAL GS 9320 0 NOFSCOODOODS 550200000 KWAZULU-NATAL GS 9320 0 NOFSCOODOODS 550200000 KWAZULU-NATAL GS 9430 0 NOFSCOODOODS 550200000 KWAZULU-NATAL | 2 | N0FS00000000549800002 | KWAZULU-NATAL | \$9 | 9122 | 3 | NOGS00000000012200003 |
| NOFSGOODOODS 50400000 KWAZULU-NATAL GS 9185 0 NOFSGOODOODS 50400000 KWAZULU-NATAL GS 9207 0 NOFSGOODOODS 50500000 KWAZULU-NATAL GS 9214 0 NOFSGOODOODS 50500000 KWAZULU-NATAL GS 9214 0 NOFSGOODOODS 50500000 KWAZULU-NATAL GS 9214 0 NOFSGOODOODS 50600000 KWAZULU-NATAL GS 9214 0 NOFSGOODOODS 50600000 KWAZULU-NATAL GS 9214 0 NOFSGOODOODS 50600000 KWAZULU-NATAL GS 9214 0 NOFSGOODOODS 50700000 KWAZULU-NATAL GS 9214 0 NOFSGOODOODS 50700000 KWAZULU-NATAL GS 9326 0 NOFSGOODOOODS 50700000 KWAZULU-NATAL GS 9320 0 NOFSGOODOOOS 50700000 KWAZULU-NATAL GS 9320 0 NOFSGOODOOOS 50700000 KWAZULU-NATAL GS 9420 0 NOFSGOODOOOS 57700000 KWAZULU-NATAL GS | 'n | N0FS00000000549800003 | KWAZULU-NATAL | 65 | 9156 | | NOGS00000000015600000 |
| NPFS000000055G400001 KWAZULU-NATAL GS 9274 0 NPFS000000005SG500000 KWAZULU-NATAL GS 9214 1 NPFS000000005SG5000001 KWAZULU-NATAL GS 9214 1 NPFS000000005SG5000001 KWAZULU-NATAL GS 9214 4 NPFS0000000005SG5000000 KWAZULU-NATAL GS 930B 0 NPFS0000000005SG5000000 KWAZULU-NATAL GS 932B 0 NPFS0000000005SG500000 KWAZULU-NATAL GS 932B 0 NPFS0000000005SG500000 KWAZULU-NATAL GS 932B 0 NPFS0000000005SG500000 KWAZULU-NATAL GS 932B 0 NPFS0000000005SG5000000 KWAZULU-NATAL GS 942B 0 NPFS0000000005SG5000000 KWAZULU-NATAL <td>0</td> <td>N0FS00000000550400000</td> <td>KWAZULU-NATAL</td> <td>99</td> <td>9185</td> <td>0</td> <td>N0GS00000000018500000</td> | 0 | N0FS00000000550400000 | KWAZULU-NATAL | 99 | 9185 | 0 | N0GS00000000018500000 |
| NOFSDODODOODSSGSGDOOD KWAZULU-NATAL GS 9214 1 NOFSDODOODOOSSGSGBOODO KWAZULU-NATAL GS 9214 2 NOFSDOODOOOSSGSBOODO KWAZULU-NATAL GS 9214 3 NOFSDOODOOOSSGSBOODOO KWAZULU-NATAL GS 9214 4 NOFSDOODOOOSSGSBOODOO KWAZULU-NATAL GS 9214 4 NOFSDOODOOOSSGSBOODOO KWAZULU-NATAL GS 9214 4 NOFSDOODOOOSSGSDOOOO KWAZULU-NATAL GS 9326 921 NOFSDOODOOOSSGSDOOOO KWAZULU-NATAL GS 9350 0 NOFSDOODOOOOSSGSDOOOO KWAZULU-NATAL GS 9350 0 NOFSDOODOOOOSSGSDOOOO KWAZULU-NATAL GS 9350 0 NOFSDOODOOOOSSGSBOOOOO KWAZULU-NATAL GS 9350 0 NOFSDOODOOOOSSGSBOOOOO KWAZULU-NATAL GS 9432 0 NOFSDOODOOOSSGSBOOOOO KWAZULU-NATAL GS 9433 0 NOFSDOODOOOSSGSBOOOO KWAZULU-NATAL GS | П | N0FS00000000550400001 | KWAZULU-NATAL | 65 | 9207 | 0 | N0GS00000000920700000 |
| NOFSDO000005SGS00001 KWAZULU-NATAL GS 9214 1 NOFSD0000000SSGS00000 KWAZULU-NATAL GS 9214 4 NOFSD0000000SSSGS00000 KWAZULU-NATAL GS 9214 4 NOFSD0000000SSSGS00000 KWAZULU-NATAL GS 9214 4 NOFSD0000000SSGT00000 KWAZULU-NATAL GS 9214 4 NOFSD0000000SG4700001 KWAZULU-NATAL GS 9214 4 NOFSD0000000SG4700001 KWAZULU-NATAL GS 9350 0 NOFS0000000SG4700001 KWAZULU-NATAL GS 9350 0 NOFS0000000SG4700002 KWAZULU-NATAL GS 9350 0 NOFS0000000SG5200001 KWAZULU-NATAL GS 9350 0 NOFS0000000SG5200002 KWAZULU-NATAL GS 9350 A NOFS00000000SG5200001 KWAZULU-NATAL GS 9424 0 NOFS00000000SG5200001 KWAZULU-NATAL GS 9424 0 NOFS00000000SG7400002 KWAZULU-NATAL GS <td>0</td> <td>N0FS00000000550500000</td> <td>KWAZULU-NATAL</td> <td>GS</td> <td>9214</td> <td></td> <td>N0GS000000000921400000</td> | 0 | N0FS00000000550500000 | KWAZULU-NATAL | GS | 9214 | | N0GS000000000921400000 |
| NOFSODOGOGOS SEGODOC KWAZULU-NATAL GS 9214 3 NOFSODOGOGOS SEGODOCO KWAZULU-NATAL GS 9214 4 NOFSODOGOGOS SEGOGOCO KWAZULU-NATAL GS 9214 4 NOFSODOGOGOS SEGOGOCO KWAZULU-NATAL GS 9214 4 NOFSODOGOGOS SEGOGOCO KWAZULU-NATAL GS 9214 7 NOFSODOGOGOS SEGOGOCO KWAZULU-NATAL GS 9326 0 NOFSODOGOGOS SEGOGOCO KWAZULU-NATAL GS 9350 0 NOFSODOGOGOS SEGOGOCO KWAZULU-NATAL GS 9424 0 NOFSOCOGOGOS SEGOGOCO KWAZULU-NATAL GS 9424 0 NOFSOCOGOGOS SEGOGOCO KWAZULU-NATAL GS 9424 0 NOFSOCOGOGOS STATOGOCO KWAZULU-NATAL GS< | 1 | N0FS00000000550500001 | KWAZULU-NATAL | 65 | 9214 | 1 | N0GS000000000921400001 |
| NOFSD000000555800001 KWAZULU-NATAL GS 9214 4 NOFSD000000555800001 KWAZULU-NATAL GS 9214 4 NOFS0000000555300000 KWAZULU-NATAL GS 9214 7 NOFS0000000554700000 KWAZULU-NATAL GS 9214 8 NOFS0000000554700000 KWAZULU-NATAL GS 936 0 NOFS00000005564700001 KWAZULU-NATAL GS 9350 0 NOFS00000005562700002 KWAZULU-NATAL GS 9350 0 NOFS0000000556200000 KWAZULU-NATAL GS 9350 0 NOFS0000000556200000 KWAZULU-NATAL GS 9350 4 NOFS0000000556200000 KWAZULU-NATAL GS 9350 4 NOFS0000000556200000 KWAZULU-NATAL GS 9420 0 NOFS0000000557600000 KWAZULU-NATAL GS 9420 0 NOFS0000000573600000 KWAZULU-NATAL GS 9774 0 NOFS00000000573600000 KWAZULU-NATAL GS | 2 | N0FS00000000550500002 | KWAZULU-NATAL | \$9 | 9214 | 7 | N0GS00000000031400002 |
| NOFS0000000556800001 KWAZULU-NATAL GS 9214 7 NOFS0000000555400000 KWAZULU-NATAL GS 9214 7 NOFS00000005564700000 KWAZULU-NATAL GS 9214 7 NOFS0000000564700001 KWAZULU-NATAL GS 9277 0 NOFS0000000564700001 KWAZULU-NATAL GS 9350 0 NOFS0000000565200001 KWAZULU-NATAL GS 9350 0 NOFS0000000565200002 KWAZULU-NATAL GS 9350 0 NOFS0000000565200003 KWAZULU-NATAL GS 9350 0 NOFS0000000565200003 KWAZULU-NATAL GS 9350 0 NOFS0000000556200003 KWAZULU-NATAL GS 9420 0 NOFS0000000556200003 KWAZULU-NATAL GS 9420 0 NOFS0000000557600000 KWAZULU-NATAL GS 9420 0 NOFS0000000573600001 KWAZULU-NATAL GS 9774 1 NOFS00000000573600000 KWAZULU-NATAL GS | 0 | N0FS00000000556800000 | KWAZULU-NATAL | 59 | 9214 | 3 | N0GS0000000001400003 |
| NOFS0000000555900000 KWAZULU-NATAL GS 9214 R NOFS00000005564700000 KWAZULU-NATAL GS 9777 0 NOFS00000005564700001 KWAZULU-NATAL GS 9370 0 NOFS00000005564700002 KWAZULU-NATAL GS 9350 0 NOFS0000000556200000 KWAZULU-NATAL GS 9350 0 NOFS0000000556200001 KWAZULU-NATAL GS 9350 0 NOFS0000000565200002 KWAZULU-NATAL GS 9350 0 NOFS0000000565000001 KWAZULU-NATAL GS 9350 0 NOFS000000056500002 KWAZULU-NATAL GS 9424 0 NOFS0000000557600003 KWAZULU-NATAL GS 9420 0 NOFS0000000573600001 KWAZULU-NATAL GS 9420 0 NOFS0000000573600001 KWAZULU-NATAL GS 9766 3 NOFS0000000573600001 KWAZULU-NATAL GS 9774 1 NOFS0000000577600002 KWAZULU-NATAL GS | 1 | N0FS00000000556800001 | KWAZULU-NATAL | \$9 | 9214 | | N0GS0000000001400004 |
| NOFS0000000555400000 KWAZULU-NATAL GS 9214 B NOFS0000000565470000 KWAZULU-NATAL GS 9327 0 NOFS0000000565470000 KWAZULU-NATAL GS 9360 0 NOFS0000000556270000 KWAZULU-NATAL GS 9350 2 NOFS0000000565200001 KWAZULU-NATAL GS 9350 3 NOFS0000000565200001 KWAZULU-NATAL GS 9350 4 NOFS0000000565200002 KWAZULU-NATAL GS 9350 4 NOFS0000000565200003 KWAZULU-NATAL GS 9420 6 NOFS000000056500000 KWAZULU-NATAL GS 9420 6 NOFS0000000575600000 KWAZULU-NATAL GS 9420 6 NOFS0000000575600000 KWAZULU-NATAL GS 9761 1 NOFS0000000573600000 KWAZULU-NATAL GS 9761 1 NOFS0000000573600000 KWAZULU-NATAL GS 9774 1 NOFS0000000057760000 KWAZULU-NATAL GS <t< td=""><td>0</td><td>N0FS00000000559000000</td><td>KWAZULU-NATAL</td><td>SĐ</td><td>9214</td><td>7</td><td>N0GS0000000001400007</td></t<> | 0 | N0FS00000000559000000 | KWAZULU-NATAL | SĐ | 9214 | 7 | N0GS0000000001400007 |
| NOFS0000000564700001 KWAZUILU-NATAI GS 9377 0 NOFS0000000564700001 KWAZUILU-NATAI GS 9380 0 NOFS00000005654700001 KWAZUILU-NATAI GS 9350 2 NOFS0000000556200001 KWAZUILU-NATAI GS 9350 3 NOFS0000000556200002 KWAZUILU-NATAI GS 9350 4 NOFS0000000556200003 KWAZUILU-NATAI GS 9420 6 NOFS0000000556200003 KWAZUILU-NATAI GS 9420 6 NOFS0000000556200000 KWAZUILU-NATAI GS 9420 6 NOFS0000000557600000 KWAZUILU-NATAI GS 9420 6 NOFS0000000573600001 KWAZUILU-NATAI GS 9431 0 NOFS0000000573600001 KWAZUILU-NATAI GS 9751 0 NOFS0000000573600002 KWAZUILU-NATAI GS 9774 1 NOFS0000000577600004 KWAZUILU-NATAI GS 9774 1 NOFS0000000577600006 KWAZUILU-NATAI GS | 0 | N0FS00000000559400000 | KWAZULU-NATAL | GS GS | 9214 | | N0GS00000000921400008 |
| NOFS0000000564700001 KWAZUILU-NATAI GS 930B O NOFS0000000565200002 KWAZUILU-NATAI GS 9350 2 NOFS0000000565200002 KWAZUILU-NATAI GS 9350 3 NOFS0000000565200002 KWAZUILU-NATAI GS 9350 3 NOFS0000000565200002 KWAZUILU-NATAI GS 9420 4 NOFS000000056500001 KWAZUILU-NATAI GS 9420 0 NOFS000000056500001 KWAZUILU-NATAI GS 9424 0 NOFS0000000573600001 KWAZUILU-NATAI GS 9424 0 NOFS0000000573600001 KWAZUILU-NATAI GS 9424 0 NOFS0000000573600001 KWAZUILU-NATAI GS 9756 1 NOFS0000000573600001 KWAZUILU-NATAI GS 9756 1 NOFS0000000573600002 KWAZUILU-NATAI GS 9756 1 NOFS0000000573600002 KWAZUILU-NATAI GS 9774 1 NOFS00000000577600006 KWAZUILU-NATAI GS </td <td>0</td> <td>N0FS00000000564700000</td> <td>KWAZULU-NATAL</td> <td>GS GS</td> <td>9277</td> <td>0</td> <td>N0GS00000000927700000</td> | 0 | N0FS00000000564700000 | KWAZULU-NATAL | GS GS | 9277 | 0 | N0GS00000000927700000 |
| NOFS0000000564700002 KWAZUILU-NATAI GS 9350 C NOFS0000000556200003 KWAZUILU-NATAI GS 9350 2 NOFS00000005562200003 KWAZUILU-NATAI GS 9350 3 NOFS0000000556200003 KWAZUILU-NATAI GS 9350 4 NOFS0000000556200003 KWAZUILU-NATAI GS 9420 0 NOFS0000000556900000 KWAZUILU-NATAI GS 9420 0 NOFS0000000557600000 KWAZUILU-NATAI GS 9420 0 NOFS0000000573600000 KWAZUILU-NATAI GS 9421 0 NOFS0000000573600000 KWAZUILU-NATAI GS 9761 1 NOFS000000057360000 KWAZUILU-NATAI GS 9761 1 NOFS000000057360000 KWAZUILU-NATAI GS 9761 1 NOFS000000057360000 KWAZUILU-NATAI GS 9774 1 NOFS000000057760000 KWAZUILU-NATAI GS 9831 1 NOFS000000057760000 KWAZUILU-NATAI GS | 1 | N0FS00000000564700001. | KWAZULU-NATAL | GS | 9308 | | N0GS00000000930800000 |
| NOFS0000000565200000 KWAZUILU-NATAI GS 9350 3 NOFS0000000565200001 KWAZUILU-NATAI GS 9350 3 NOFS0000000565200002 KWAZUILU-NATAI GS 9350 6 NOFS0000000565200003 KWAZUILU-NATAI GS 9420 0 NOFS00000005656200000 KWAZUILU-NATAI GS 9431 0 NOFS0000000556600000 KWAZUILU-NATAI GS 9431 0 NOFS000000055760000 KWAZUILU-NATAI GS 9431 0 NOFS000000057760000 KWAZUILU-NATAI GS 9761 0 NOFS000000057760000 KWAZUILU-NATAI GS 9761 0 NOFS000000057760000 KWAZUILU-NATAI GS 9774 1 NOFS00000005774700003 KWAZUILU-NATAI GS 9774 1 NOFS000000057760000 KWAZUILU-NATAI GS 9831 1 NOFS000000057760000 KWAZUILU-NATAI GS 9831 1 NOFS000000057760000 KWAZUILU-NATAI GS | 2 | N0FS00000000564700002 | KWAZULU-NATAL | GS | 9350 | | N0GS00000000935000000 |
| NOFS0000000565200001 KWAZUILU-NATAI GS 9350 4 NOFS0000000565200002 KWAZUILU-NATAI GS 9350 4 NOFS0000000556500003 KWAZUILU-NATAI GS 9420 0 NOFS0000000556600001 KWAZUILU-NATAI GS 9420 0 NOFS0000000575600001 KWAZUILU-NATAI GS 9431 0 NOFS0000000575600001 KWAZUILU-NATAI GS 9431 0 NOFS0000000575600001 KWAZUILU-NATAI GS 9761 0 NOFS0000000577600002 KWAZUILU-NATAI GS 9766 1 NOFS0000000573700000 KWAZUILU-NATAI GS 9774 0 NOFS0000000574700000 KWAZUILU-NATAI GS 9774 1 NOFS0000000574700000 KWAZUILU-NATAI GS 9831 1 NOFS000000057760000 KWAZUILU-NATAI GS 9831 1 NOFS000000057760000 KWAZUILU-NATAI GS 9831 1 NOFS000000057760000 KWAZUILU-NATAI GS <td>0</td> <td>N0FS00000000565200000</td> <td>KWAZULU-NATAL</td> <td>GS</td> <td>9350</td> <td>2</td> <td>N0GS00000000935000002</td> | 0 | N0FS00000000565200000 | KWAZULU-NATAL | GS | 9350 | 2 | N0GS00000000935000002 |
| NOFS0000000565200002 KWAZULU-NATAL GS 9350 A NOFS0000000565200003 KWAZULU-NATAL GS 9320 S NOFS0000000556900001 KWAZULU-NATAL GS 9420 O NOFS0000000573600001 KWAZULU-NATAL GS 9424 O NOFS0000000573600001 KWAZULU-NATAL GS 9431 O NOFS0000000573600001 KWAZULU-NATAL GS 9741 O NOFS0000000573600002 KWAZULU-NATAL GS 9761 D NOFS0000000573600003 KWAZULU-NATAL GS 9766 D NOFS0000000573700000 KWAZULU-NATAL GS 9774 D NOFS0000000574700000 KWAZULU-NATAL GS 9774 D NOFS0000000574700000 KWAZULU-NATAL GS 9831 D NOFS000000057760000 KWAZULU-NATAL GS 9831 D NOFS000000057760000 KWAZULU-NATAL GS 9878 D NOFS0000000057760000 KWAZULU-NATAL GS <td< td=""><td>1</td><td>N0FS00000000565200001</td><td>KWAZULU-NATAL</td><td>GS GS</td><td>9350</td><td>3</td><td>NOGS00000000035000003</td></td<> | 1 | N0FS00000000565200001 | KWAZULU-NATAL | GS GS | 9350 | 3 | NOGS00000000035000003 |
| NOFS0000000555200003 KWAZULU-NATAL GS 9450 S NOFS0000000556900000 KWAZULU-NATAL GS 9420 O NOFS000000057360000 KWAZULU-NATAL GS 9424 O NOFS000000057360000 KWAZULU-NATAL GS 9434 O NOFS000000057360000 KWAZULU-NATAL GS 9761 O NOFS000000057360000 KWAZULU-NATAL GS 9761 D NOFS0000000573760000 KWAZULU-NATAL GS 9761 D NOFS0000000573700000 KWAZULU-NATAL GS 9774 D NOFS0000000573700000 KWAZULU-NATAL GS 9774 D NOFS0000000573700000 KWAZULU-NATAL GS 9831 D NOFS0000000573700000 KWAZULU-NATAL GS 9831 D NOFS000000057760000 KWAZULU-NATAL GS 9831 D NOFS000000057760000 KWAZULU-NATAL GS 9831 D NOFS0000000057760000 KWAZULU-NATAL GS 987 | 2 | N0FS00000000565200002 | KWAZULU-NATAL | 89 | 9350 | | N0GS000000000935000004 |
| NOFSO0000005578600001 KWAZULU-NATAL GS 9420 0 NOFS00000005658600001 KWAZULU-NATAL GS 9424 0 NOFS00000005758600001 KWAZULU-NATAL GS 9431 0 NOFS0000000573600001 KWAZULU-NATAL GS 9541 0 NOFS0000000573600003 KWAZULU-NATAL GS 9761 0 NOFS0000000573600003 KWAZULU-NATAL GS 9766 1 NOFS0000000574700000 KWAZULU-NATAL GS 9774 0 NOFS0000000574700000 KWAZULU-NATAL GS 9774 1 NOFS0000000574700000 KWAZULU-NATAL GS 9831 0 NOFS0000000574700000 KWAZULU-NATAL GS 9831 1 NOFS0000000577600000 KWAZULU-NATAL GS 9831 2 NOFS000000057760000 KWAZULU-NATAL GS 9831 2 NOFS000000057760000 KWAZULU-NATAL GS 9878 1 NOFS000000057760000 KWAZULU-NATAL GS < | 3 | N0FS00000000565200003 | KWAZULU-NATAL | GS | 9350 | | |
| NOFS0000000557660001 KWAZULU-NATAL GS 9424 0 NOFS000000057360000 KWAZULU-NATAL GS 9431 0 NOFS000000057360000 KWAZULU-NATAL GS 9761 0 NOFS000000057360000 KWAZULU-NATAL GS 9761 0 NOFS000000057360000 KWAZULU-NATAL GS 9766 1 NOFS0000000573700000 KWAZULU-NATAL GS 9774 0 NOFS0000000574700000 KWAZULU-NATAL GS 9774 1 NOFS0000000574700000 KWAZULU-NATAL GS 9831 0 NOFS0000000574700000 KWAZULU-NATAL GS 9831 1 NOFS000000057700000 KWAZULU-NATAL GS 9831 1 NOFS000000057760000 KWAZULU-NATAL GS 9831 1 NOFS000000057760000 KWAZULU-NATAL GS 9878 1 NOFS000000057760000 KWAZULU-NATAL GS 9878 1 NOFS0000000587760000 KWAZULU-NATAL GS 9878< | 0 | N0FS00000000569600000 | KWAZULU-NATAL | SB | 9420 | | N0GS00000000942000000 |
| NOFS0000000537860000 KWAZULU-NATAL GS 9433 0 NOFS00000005378600001 KWAZULU-NATAL GS 9541 0 NOFS0000000537860002 KWAZULU-NATAL GS 9761 1 NOFS0000000537400003 KWAZULU-NATAL GS 9766 3 NOFS00000005374700000 KWAZULU-NATAL GS 9774 0 NOFS00000005374700000 KWAZULU-NATAL GS 9774 1 NOFS00000005374700000 KWAZULU-NATAL GS 9774 1 NOFS00000005374700000 KWAZULU-NATAL GS 9831 0 NOFS0000000537700000 KWAZULU-NATAL GS 9831 1 NOFS0000000537700000 KWAZULU-NATAL GS 9831 1 NOFS0000000537760000 KWAZULU-NATAL GS 9878 1 NOFS0000000537760000 KWAZULU-NATAL GS 9878 1 NOFS0000000537760000 KWAZULU-NATAL GS 9878 1 NOFS0000000537760000 KWAZULU-NATAL GS | 1 | N0FS00000000569600001 | KWAZULU-NATAL | GS | 9424 | | |
| NOFS0000000573600001 KWAZULU-NATAL GS 9541 0 NOFS0000000573600002 KWAZULU-NATAL GS 9761 0 NOFS0000000573600003 KWAZULU-NATAL GS 9766 3 NOFS0000000574700003 KWAZULU-NATAL GS 9774 0 NOFS0000000574700003 KWAZULU-NATAL GS 9774 0 NOFS0000000574700003 KWAZULU-NATAL GS 9831 0 NOFS0000000574700004 KWAZULU-NATAL GS 9831 1 NOFS0000000577400005 KWAZULU-NATAL GS 9831 1 NOFS0000000577600006 KWAZULU-NATAL GS 9831 2 NOFS0000000577600006 KWAZULU-NATAL GS 9831 2 NOFS0000000577600006 KWAZULU-NATAL GS 9878 1 NOFS00000005877600006 KWAZULU-NATAL GS 9878 1 NOFS000000058780000 KWAZULU-NATAL GS 9878 3 NOFS0000000058780000 KWAZULU-NATAL GS < | 0 | N0FS00000000573600000 | KWAZULU-NATAL | GS | 9433 | | |
| NOFS000000057360002 KWAZULU-NATAL GS 9761 0 NOFS000000057360003 KWAZULU-NATAL GS 9766 1 NOFS00000005734700000 KWAZULU-NATAL GS 9774 0 NOFS0000000574700003 KWAZULU-NATAL GS 9774 1 NOFS0000000574700004 KWAZULU-NATAL GS 9831 0 NOFS0000000574700006 KWAZULU-NATAL GS 9831 1 NOFS000000057760000 KWAZULU-NATAL GS 9831 1 NOFS000000057760000 KWAZULU-NATAL GS 9831 2 NOFS000000057760000 KWAZULU-NATAL GS 9831 2 NOFS000000057760000 KWAZULU-NATAL GS 9878 0 NOFS000000057760000 KWAZULU-NATAL GS 9878 1 NOFS0000000587760000 KWAZULU-NATAL GS 9878 1 NOFS0000000587760000 KWAZULU-NATAL GS 9878 3 NOFS0000000057760000 KWAZULU-NATAL GS 987 | 1 | N0FS00000000573600001 | KWAZULU-NATAL | GS | 9541 | o | NOGS000000000954100000 |
| NOF50000000573600003 KWAZULU-NATAL GS 9766 1 NOF50000000573700000 KWAZULU-NATAL GS 9766 3 NOF50000000574700003 KWAZULU-NATAL GS 9774 0 NOF50000000574700004 KWAZULU-NATAL GS 9774 1 NOF50000000574700004 KWAZULU-NATAL GS 9831 0 NOF50000000577600006 KWAZULU-NATAL GS 9831 1 NOF50000000577600006 KWAZULU-NATAL GS 9831 2 NOF50000000577600006 KWAZULU-NATAL GS 9878 0 NOF50000000577600006 KWAZULU-NATAL GS 9878 1 NOF50000000577600006 KWAZULU-NATAL GS 9878 1 NOF500000058310000 KWAZULU-NATAL GS 9878 1 NOF500000058310000 KWAZULU-NATAL GS 9878 3 | 2 | N0FS00000000573600002 | KWAZULU-NATAL | 65 | 9761 | | _ |
| NOF50000000574700000 KWAZULU-NATAL GS 9766 3 NOF50000000574700002 KWAZULU-NATAL GS 9774 0 NOF50000000574700003 KWAZULU-NATAL GS 9774 1 NOF50000000574700004 KWAZULU-NATAL GS 9831 0 NOF5000000057760006 KWAZULU-NATAL GS 9831 1 NOF5000000057760000 KWAZULU-NATAL GS 9831 1 NOF5000000057760000 KWAZULU-NATAL GS 9831 2 NOF5000000057760000 KWAZULU-NATAL GS 9831 2 NOF5000000057760000 KWAZULU-NATAL GS 9878 1 NOF50000000587760000 KWAZULU-NATAL GS 9878 1 NOF5000000058310000 KWAZULU-NATAL GS 9878 1 NOF5000000058310000 KWAZULU-NATAL GS 9878 3 | 3 | N0FS00000000573600003 | KWAZULU-NATAL | GS | 9266 | 1 | NOGS000000000976600001 |
| NOFS0000000574700002 KWAZULU-NATAL GS 9774 0 NOFS0000000574700003 KWAZULU-NATAL GS 9774 1 NOFS0000000574700004 KWAZULU-NATAL GS 9831 0 NOFS0000000577400005 KWAZULU-NATAL GS 9831 1 NOFS0000000577600006 KWAZULU-NATAL GS 9831 2 NOFS0000000577600006 KWAZULU-NATAL GS 9831 2 NOFS0000000577600006 KWAZULU-NATAL GS 9878 0 NOFS0000000577600006 KWAZULU-NATAL GS 9878 1 NOFS0000000587810000 KWAZULU-NATAL GS 9878 1 NOFS00000005878100001 KWAZULU-NATAL GS 9878 3 | 0 | N0FS00000000574700000 | KWAZULU-NATAL | GS | 9766 | 3 | NOGS000000000076600003 |
| NOFS00000005374700003 KWAZULU-NATAL GS 9774 1 NOFS00000005377000004 KWAZULU-NATAL GS 9831 0 NOFS000000005377600006 KWAZULU-NATAL GS 9831 1 NOFS00000000577600006 KWAZULU-NATAL GS 9831 2 NOFS00000000577600006 KWAZULU-NATAL GS 9878 0 NOFS0000000577600006 KWAZULU-NATAL GS 9878 1 NOFS000000058780000 KWAZULU-NATAL GS 9878 1 NOFS00000005878310000 KWAZULU-NATAL GS 9878 3 NOFS000000005878100001 KWAZULU-NATAL GS 9878 3 | 2 | N0FS00000000574700002 | KWAZULU-NATAL | GS | 9774 | | NOGS000000000977400000 |
| NOFS0000000537400004 NOFS000000005377600006 KWAZULU-NATAL GS 9831 0 NOFS00000005377600006 KWAZULU-NATAL GS 9831 1 NOFS00000005377600006 KWAZULU-NATAL GS 9831 1 NOFS00000005377600006 KWAZULU-NATAL GS 9878 0 NOFS000000053700000 KWAZULU-NATAL GS 9878 1 NOFS00000058310000 KWAZULU-NATAL GS 9878 1 NOFS0000000583100001 KWAZULU-NATAL GS 9878 3 | 3 | N0FS00000000574700003 | KWAZULU-NATAL | GS | 9774 | 1 | NOGS000000000977400001 |
| NOFS0000000574700006 KWAZULU-NATAL GS 9831 1 NOFS0000000577600000 KWAZULU-NATAL GS 9831 2 NOFS00000000577600005 KWAZULU-NATAL GS 9878 0 NOFS0000000057800006 KWAZULU-NATAL GS 9878 0 NOFS0000000583100000 KWAZULU-NATAL GS 9878 1 NOFS00000000583100001 KWAZULU-NATAL GS 9878 2 | 4 | N0FS00000000574700004 | KWAZULU-NATAL | 65 | 9831 | ō | NOGS000000000983100000 |
| NOFS000000053760000 KWAZULU-NATAL GS 9831 2 NOFS0000000537600005 KWAZULU-NATAL GS 9878 0 NOFS0000000537600006 KWAZULU-NATAL GS 9878 1 NOFS00000005378310000 KWAZULU-NATAL GS 9878 1 NOFS00000005833100001 KWAZULU-NATAL GS 9878 2 | 9 | N0FS00000000574700006 | KWAZULU-NATAL | GS | 9831 | 1 | NOGS000000000983100001 |
| NOFS0000000537600005 KWAZULU-NATAL GS 9878 0 NOFS00000000577600000 KWAZULU-NATAL GS 9878 1 NOFS0000000058310000 KWAZULU-NATAL GS 9878 2 NOFS000000005833100001 KWAZULU-NATAL GS 9878 3 | 0 | N0FS00000000577600000 | KWAZULU-NATAL | GS | 9831 | 2 | NOGS00000000983100002 |
| NoF500000000537600006 KWAZULU-NATAL GS 9878 1 NoF5000000058310000 KWAZULU-NATAL GS 9878 2 NoF500000000583100001 KWAZULU-NATAL GS 9878 3 | 5 | N0FS00000000577600005 | KWAZULU-NATAL | 65 | 9878 | | _ |
| N0FS00000000583100000 KWAZULU-NATAL GS 9878 2 N0FS00000000583100001 KWAZULU-NATAI. GS 9878 3 | 9 | N0FS00000000577600006 | KWAZULU-NATAL | 65 | 8286 | 1 | N0GS00000000987800001 |
| KWAZULU-NATAL GS 9878 3 | 0 | N0FS00000000583100000 | KWAZULU-NATAL | 65 | 9878 | | |
| | ₩ | N0FS00000000583100001 | KWAZULU-NATAL | GS GS | 8286 | | NOGS00000000987800003 |

| REGISTRATION DISTRICT | FARM NUMBER | PORTION NUMBER | LPI CODE |
|-----------------------|-------------|----------------|--|
| FS | 5212 | 1 | N0FS00000000521200001 |
| FS | 5313 | 0 | - 70 |
| FS | 5313 | 1 | NOFS00000000531300001 |
| FS | 5313 | 2 | N0FS00000000531300002 |
| FS | 5313 | 3 | NOFS00000000531300003 |
| FS | 5329 | 0 | |
| FS | 5345 | 0 | |
| FS | 5345 | 1 | |
| FS | 5353 | 0 | NOFS00000000535300000 |
| FS | 5359 | 0 | NOFS00000000535900000 |
| FS | 5359 | 1 | N0FS00000000535900001 |
| FS | 5413 | 0 | N0FS00000000541300000 |
| FS | 5413 | 2 | N0FS00000000541300002 |
| FS | 5413 | 3 | N0FS00000000541300003 |
| FS | 5413 | 4 | L |
| ES | 5452 | С | NOFS00000000545200000 |
| ES ES | 5452 | | L |
| 2 | 5752 | , | L |
| 2 1 | 7646 | 7 | 1 |
| FS | 5452 | 3 | ┙ |
| FS | 5498 | 0 | N0FS00000000549800000 |
| FS | 5498 | П | N0FS00000000549800001 |
| SH | 5498 | 2 | N0FS00000000549800002 |
| FS | 5498 | 3 | N0FS00000000549800003 |
| FS | 5504 | 0 | NOFS00000000550400000 |
| 53 | 5504 | 0 1- | |
| 53 | 7202 | | L |
| 5.1 | 2505 | | L |
| 2 2 | 5000 | 2 | |
| 2. 2. | 8955 | 1 0 | L |
| 2 21 | ממממ | - | |
| 2 5 | 0000 | 7 0 | |
| FS | 2590 | 0 | |
| FS | 2594 | 0 | |
| FS | 5647 | 0 | |
| FS | 5647 | 1 | |
| FS | 5647 | 2 | N0FS00000000564700002 |
| FS | 2925 | 0 | NOFS00000000565200000 |
| FS | 292 | ı | N0FS00000000565200001 |
| FS | 5652 | 2 | N0FS00000000565200002 |
| FS | 5652 | 3 | NOFS00000000565200003 |
| FS | 9695 | 0 | |
| FS | 9695 | 1 | N0FS00000000569600001 |
| FS | 5736 | 0 | N0FS00000000573600000 |
| FS | 5736 | T | N0FS00000000573600001 |
| FS | 5736 | 2 | N0FS00000000573600002 |
| FS | 5736 | c | NOFS00000000573600003 |
| 53 | 7777 | | L |
| 51 | 7777 | 0 (| ⊥ |
| 51 | 7772 | 2 | ⊥ |
| 2 5 | 71/0 | 0 | 1 |
| 소 | 2/4/ | 4 | |
| FS | 5747 | 9 | |
| FS | 2776 | 0 | ┙ |
| FS | 5776 | 5 | |
| FS | 5776 | 9 | N0FS00000000577600006 |
| SH | 5831 | 0 | |
| | 15031 | - | NOTCOUDO DO D |

| in Li | NOGS0000 | N0GS0000 | N0GS0000 | | N0GS0000 | | _ | | | NOGS0000 | NOGS0000 | | N0GS0000 | N0GS0000 | N0GS0000 | | _ | | _ | | N0GS0000 | NOGSOOOO | NOGS0000 | | | | NOGS0000 | | | | N0GS0000 | | N0GS0000 | | N0GS0000 | 5 - 3 | NOGS0000 | | | N0GS0000 | 5 5 | | NOGS0000 | | N0GS0000 | | NOGS0000 | | N0GS0000 | N0GS0000 | | N0GS0000 | | | NOGS0000 |
|-----------------------|-----------------------|-----------------------|-----------------------|-----------------------|-----------------------|-----------------------|-----------------------|-----------------------|------------------------|-----------------------|-----------------------|------------------------|-----------------------|-----------------------|-----------------------|-----------------------|-----------------------|--|------------------------|------------------------|-----------------------|-----------------------|-----------------------|-----------------------|-----------------------|-----------------------|-----------------------|-----------------------|-----------------------|-----------------------|-----------------------|-----------------------|-----------------------|-----------------------|-----------------------|-----------------------|-----------------------|-----------------------|-----------------------|-----------------------|-----------------------|-----------------------|-----------------------|-----------------------|-----------------------|-----------------------|-----------------------|-----------------------|-----------------------|-----------------------|-----------------------|-----------------------|-----------------------|-----------------------|-----------------------|
| PORTION NUMBER | 0 | 0 | 1 | 0 | 0 | 0 | 0 | 0 | 0 | 1 | 2 | 0 | 0 | I | 0 | 0 | 0 | 0 | 0 | 0 | 1 | 2 | 8 | 4 | 5 | 9 | 7 | 8 | 6 | 0 | 0 | 0 | 1 | 0 | 0 | 0 | 0 | 18 | 19 | 20 | 24 | 25 | 27 | 28 | 29 | 30 | 31 | 32 | 33 | 34 | 36 | 37 | 38 | 39 | 40 |
| FARM NUMBER | 9970 | 9975 | 9975 | 10056 | 10151 | 10165 | 10273 | 10345 | 10382 | 10382 | 10382 | 10569 | 10625 | 10625 | 10631 | 10654 | 10667 | 10668 | 10669 | 10670 | 10684 | 10684 | 10684 | 10684 | 10684 | 10684 | 10684 | 10684 | 10684 | 10883 | 10927 | 10961 | 10961 | 10962 | 11023 | 11045 | 11046 | 4128 | 4128 | 4128 | 4128 | 4128 | 4128 | 4128 | 4128 | 4128 | 4128 | 4128 | 4128 | 4128 | 4128 | 4128 | 4128 | 4128 | 4128 |
| REGISTRATION DISTRICT | GS | GS | GS | GS | GS | GS | GS | GS | GS | GS | GS | GS | GS | GS | GS | GS GS | GS | GS GS | GS GS | GS | GS | GS | GS | GS | GS | 95 | \$9 | 65 | 65 | 65 | 65 | 95 | \$9 | 95 | 65 | 65 | GS | GS GS |
| PROVINCE | KWAZULU-NATAL | KWAZULU-NATAL | KWAZULU-NATAL | KWAZULU-NATAL | KWAZULU-NATAL | KWAZULU-NATAL | KWAZULU-NATAL | KWAZULU-NATAL | KWAZULU-NATAL | KWAZULU-NATAL | KWAZULU-NATAL | KWAZULU-NATAL | KWAZULU-NATAL | KWAZULU-NATAL | KWAZULU-NATAL | KWAZULU-NATAL | KWAZULU-NATAL | KWAZULU-NATAL | KWAZULU-NATAL | KWAZULU-NATAL | KWAZULU-NATAL | KWAZULU-NATAL | KWAZULU-NATAL | KWAZULU-NATAL | KWAZULU-NATAL | KWAZULU-NATAL | KWAZULU-NATAL | KWAZULU-NATAL | KWAZULU-NATAL | KWAZULU-NATAL | KWAZULU-NATAL | KWAZULU-NATAL | KWAZULU-NATAL | KWAZULU-NATAL | KWAZULU-NATAL | KWAZULU-NATAL | KWAZULU-NATAL | KWAZULU-NATAL | KWAZULU-NATAL | KWAZULU-NATAL | KWAZULU-NATAL | KWAZULU-NATAL | KWAZULU-NATAL | KWAZULU-NATAL | KWAZULU-NATAL | KWAZULU-NATAL | KWAZULU-NATAL |
| | | | | | | 0 1 | | | | | | | | | | | | | | | | | | | | | | | 0. (| | | .00 | | | | | 20 00 | | | | | | | | | 5. 50 | | | 2 30 | | | | | 540.0 | |
| LPI CODE | N0FS00000000584300000 | N0FS00000000584300001 | N0FS00000000584300002 | N0FS00000000584300003 | N0FS00000000585900000 | N0FS00000000585900001 | N0FS00000000590400000 | N0FS00000000590400001 | NOFS000000000590400002 | N0FS00000000590400003 | NOFS00000000590500000 | N0FS00000000590500001. | N0FS00000000590500002 | N0FS00000000590500003 | N0FS00000000590500004 | N0FS00000000596500000 | N0FS00000000596500001 | NOFS000000000000000000000000000000000000 | N0FS000000000600900003 | N0FS000000000600900004 | N0FS00000001489900013 | NOFS00000001598800050 | NOFS00000001598800051 | NOFS00000001598800052 | N0FS00000001598800053 | N0FS00000001598800054 | N0FS00000001598800055 | N0FS00000001598800056 | NOFS00000001598800057 | N0FS00000001598800058 | N0FS00000001598800059 | N0FS00000001598800060 | N0FS00000001598800061 | N0FS00000001598800062 | N0FS00000001598800063 | N0FS00000001598800064 | N0FS00000001598800065 | N0FS00000001598800066 | N0FS00000001598800067 | N0FS00000001598800068 | N0FS00000001598800069 | N0FS00000001598800070 | N0FS00000001598800071 | N0FS00000001598800072 | N0FS00000001598800073 | N0FS00000001598800074 | N0FS00000001598800075 | N0FS00000001598800076 | N0FS00000001598800077 | N0FS00000001598800078 | N0FS00000001598800079 | N0FS00000001598800080 | N0FS00000001598800081 | N0FS00000001598800082 | N0FS00000001598800083 |
| PORTION NUMBER | 0 | 1 | 2 | 3 | 0 | T | 0 | T | 2 | 3 | 0 | T | 2 | 8 | 4 | 0 | 1 | 0 | 3 | 4 | 13 | 20 | 51 | 52 | 53 | 54 | 55 | 95 | 22 | 85 | 59 | 09 | 19 | 9 | 69 | 199 | 59 | 99 | 29 | 89 | 69 | 20 | 7.1 | 7.2 | 73 | 74 | 75 | 9/ | <i>LL</i> | | | 80 | 81 | | 83 |
| FARM NUMBER | 5843 | 5843 | 5843 | 5843 | 5859 | 5859 | 5904 | 5904 | 5904 | 5904 | 5905 | 5905 | 5905 | 2065 | 2065 | 5965 | 5965 | 6009 | 6009 | 6009 | 14899 | 15988 | 15988 | 15988 | 15988 | 15988 | 15988 | 15988 | 15988 | 15988 | 15988 | 15988 | 15988 | 15988 | 15988 | 15988 | 15988 | 15988 | 15988 | 15988 | 15988 | 15988 | 15988 | 15988 | 15988 | 15988 | 15988 | 15988 | 15988 | 15988 | 15988 | 15988 | 15988 | 15988 | 15988 |
| REGISTRATION DISTRICT | FS | FS | FS | FS | FS | FS | FS | FS | FS | FS | FS | FS | FS | FS | FS | FS | FS | FS | FS | FS | FS | FS | FS | FS | FS | FS | FS | FS | FS | FS | FS | FS | FS | FS | FS | FS | FS | FS | FS | FS | FS | FS | FS | FS | FS | FS | FS |
| PROVINCE | KWAZULU-NATAL | KWAZULU-NATAL | KWAZULU-NATAL | KWAZULU-NATAL | KWAZULU-NATAL | KWAZULU-NATAL | KWAZULU-NATAL | KWAZULU-NATAL | KWAZULU-NATAL | KWAZULU-NATAL | KWAZULU-NATAL | KWAZULU-NATAL | KWAZULU-NATAL | KWAZULU-NATAL | KWAZULU-NATAL | KWAZULU-NATAL | KWAZULU-NATAL | KWAZULU-NATAL | KWAZULU-NATAL | KWAZULU-NATAL | KWAZULU-NATAL | KWAZULU-NATAL | KWAZULU-NATAL | KWAZULU-NATAL | KWAZULU-NATAL | KWAZULU-NATAL | KWAZULU-NATAL | KWAZULU-NATAL | KWAZULU-NATAL | KWAZULU-NATAL | KWAZULU-NATAL | KWAZULU-NATAL | KWAZULU-NATAL | KWAZULU-NATAL | KWAZULU-NATAL | KWAZULU-NATAL | KWAZULU-NATAL | KWAZULU-NATAL | KWAZULU-NATAL | KWAZULU-NATAL | KWAZULU-NATAL | KWAZULU-NATAL | KWAZULU-NATAL | KWAZULU-NATAL | KWAZULU-NATAL | KWAZULU-NATAL | KWAZULU-NATAL |

| T FARM NUMBER PORTION NU | PORTION NUMBER | LPI CODE | PROVINCE | REGISTRATION DISTRICT | FARM NUMBER | PORTION NUMBER | LPI CODE |
|--------------------------|----------------|-----------------------|-----------------|-----------------------|-------------|----------------|-----------------------|
| 15988 | 84 | N0FS00000001598800084 | KWAZULU-NATAL | GS | 4128 | 41 N | N0GS00000000412800041 |
| 15988 | 85 | N0FS00000001598800085 | KWAZULU-NATAL | 65 | 14988 | 0 | N0GS00000001498800000 |
| 15988 | | N0FS00000001598800086 | KWAZULU-NATAL | GS | 14997 | 0 | N0GS00000001499700000 |
| 15988 | | N0FS00000001598800087 | KWAZULU-NATAL | GS | 15009 | N 0 | N0GS00000001500900000 |
| 15988 | 88 | N0FS00000001598800088 | KWAZULU-NATAL | GS | 15028 | 0 0 | N0GS00000001502800000 |
| 15988 | | N0FS00000001598800089 | KWAZULU-NATAL | GS | 15028 | 1 N | N0GS00000001502800001 |
| 15988 | | N0FS00000001598800090 | KWAZULU-NATAL | GS | 15028 | 2 N | N0GS00000001502800002 |
| 15988 | | N0FS00000001598800091 | KWAZULU-NATAL | GS | 15028 | 3 8 | N0GS00000001502800003 |
| 15988 | 92 | N0FS00000001598800092 | KWAZULU-NATAL | GS | 15029 | N 0 | N0GS00000001502900000 |
| 15988 | 66 | N0FS00000001598800093 | KWAZULU-NATAL | GS GS | 15029 | 1 N | N0GS00000001502900001 |
| 15988 | | N0FS00000001598800094 | KWAZULU-NATAL | GS | 15029 | 8 | N0GS00000001502900003 |
| 15988 | 95 | N0FS0000001598800095 | KWAZULU-NATAL | GS | 15082 | 0 | N0GS00000001508200000 |
| 15988 | 96 | N0FS00000001598800096 | KWAZULU-NATAL | GS | 15109 | 0 | N0GS00000001510900000 |
| 15988 | | N0FS00000001598800097 | KWAZULU-NATAL | GS | 15150 | 0 | N0GS00000001515000000 |
| 15988 | 86 | N0FS00000001598800098 | KWAZULU-NATAL | GS | 15175 | 0 | N0GS0000001517500000 |
| 15988 | | N0FS00000001598800099 | KWAZULU-NATAL | GS | 15175 | T. | N0GS00000001517500001 |
| 15988 | 100 | N0FS00000001598800100 | KWAZULU-NATAL | GS | 15175 | 4 | N0GS00000001517500004 |
| 15988 | 101 | N0FS00000001598800101 | KWAZULU-NATAL | GS | 15175 | 2 5 | N0GS00000001517500005 |
| 15988 | 102 | N0FS00000001598800102 | KWAZULU-NATAL | GS | 15175 | 9 | N0GS00000001517500006 |
| 15988 | | N0FS00000001598800104 | KWAZULU-NATAL | GS | 15175 | Ż | N0GS00000001517500007 |
| 15988 | 105 | N0FS00000001598800105 | KWAZULU-NATAL | 65 | 15184 | 0 | N0GS00000001518400000 |
| 15988 | 106 | N0FS00000001598800106 | KWAZULU-NATAL | 65 | 15184 | 1 | N0GS00000001518400001 |
| 15988 | 107 | N0FS00000001598800107 | KWAZULU-NATAL | GS | 15184 | 2 N | N0GS00000001518400002 |
| 15988 | | NOFS0000001598800108 | KWAZULU-NATAL | GS | 15184 | 2 8 | NOGS00000001518400003 |
| 15988 | | NOFS00000001598800109 | KWAZUI II-NATAI | 59 | 15184 | A 4 | NOGS0000001518400004 |
| 15988 | | NOFS0000001598800110 | KWAZULU-NATAL | \$9 | 15184 | | NOGS0000001518400005 |
| 15988 | | NOFS00000001598800111 | KWAZUI U-NATAI | 65 | 15184 | | N0GS00000001518400006 |
| 15988 | | NOFS00000001598800112 | KWAZULU-NATAL | 65 | 15184 | | NOGS00000001518400007 |
| 15988 | | NOFSO000001598800113 | KWAZUIII-NATAI | 55 | 15184 | × × | NGS0000001518400008 |
| 15088 | | NIOESOCOCOCCECCEC | KWAZIIII-NATAI | 500 | 15261 | _ | NOGS0000001525100000 |
| 11000 | | NOFSOCOOOST PROPERTY | NWAZOLO-NATAL | 55 | 10201 | | Nogsococociszatoooo |
| 15988 | | NOFSCOODOOOTEOBOOTTS | KWAZULU-NATAL | 85 | 15284 | 2 2 | 065000000152840000 |
| 15988 | | NOFSUCUCIONALIS | KWAZULU-INATAL | 65 | T3Z84 | 2 : | NUGSOUGOOOTSZ84000T |
| 15988 | | NOFS0000001598800117 | KWAZULU-NATAL | GS | 15284 | 2 2 | N0GS00000001528400002 |
| 15988 | | NOFS0000001598800118 | KWAZULU-NATAL | GS | 15284 | 8 | N0GS00000001528400003 |
| 15988 | | NOFS00000001598800119 | KWAZULU-NATAL | GS | 15284 | _ | N0GS00000001528400004 |
| 15988 | | N0FS00000001598800120 | KWAZULU-NATAL | GS | 15284 | Z S | N0GS00000001528400005 |
| 15988 | | N0FS00000001598800121 | KWAZULU-NATAL | GS | 15284 | 9 | N0GS00000001528400006 |
| 15988 | 122 | N0FS00000001598800122 | KWAZULU-NATAL | GS | 15284 | Z | N0GS00000001528400007 |
| 15988 | | N0FS00000001598800123 | KWAZULU-NATAL | GS | 15284 | 8 | N0GS00000001528400008 |
| 15988 | | N0FS00000001598800124 | KWAZULU-NATAL | GS | 15284 | 6 | N0GS00000001528400009 |
| 15988 | 125 | N0FS00000001598800125 | KWAZULU-NATAL | GS | 15366 | 0 | N0GS00000001536600000 |
| 15988 | | N0FS00000001598800126 | KWAZULU-NATAL | GS | 15366 | Z T | N0GS00000001536600001 |
| 15988 | | | KWAZULU-NATAL | GS | 15366 | 2 N | N0GS00000001536600002 |
| 15988 | 128 | | KWAZULU-NATAL | GS | 15366 | 3 N | N0GS00000001536600003 |
| 15988 | 129 | N0FS00000001598800129 | KWAZULU-NATAL | 65 | 15366 | A 4 | N0GS00000001536600004 |
| 15988 | 130 | N0FS00000001598800130 | KWAZULU-NATAL | GS | 15367 | 0 | N0GS00000001536700000 |
| 15988 | 131 | N0FS00000001598800131 | KWAZULU-NATAL | GS | 15367 | T | N0GS00000001536700001 |
| 15988 | 132 | N0FS00000001598800132 | KWAZULU-NATAL | 65 | 15367 | 2 0 | N0GS00000001536700002 |
| 15988 | 133 | N0FS00000001598800133 | KWAZULU-NATAL | 65 | 15367 | 3 8 | N0GS00000001536700003 |
| 15988 | 134 | N0FS00000001598800134 | KWAZULU-NATAL | 65 | 15415 | 0 | N0GS00000001541500000 |
| 17968 | 0 | N0FS00000001796800000 | KWAZULU-NATAL | 65 | 15550 | 0 | N0GS00000001555000000 |
| 18014 | 0 | N0FS00000001801400000 | KWAZULU-NATAL | 65 | 15550 | ī | N0GS00000001555000001 |
| 18045 | 0 | | KWAZULU-NATAL | 65 | 15551 | N 0 | N0GS00000001555100000 |
| 18045 | 1 | N0FS00000001804500001 | KWAZULU-NATAL | GS | 15568 | 0 | N0GS00000001556800000 |
| 18045 | 2 | N0FS00000001804500002 | KWAZULU-NATAL | GS GS | 15568 | <u> </u> | N0GS00000001556800001 |

| DDOWNCE | BECIETBATION DISTBICT FABRA NI IMBED | CADAA MIINABED | DODITION NI INABED | 1000 |
|----------------|--------------------------------------|----------------|--------------------|------------------------|
| KWAZUI U-NATAI | FS FS | 15988 | rokilon Noiviber | NOFS0000001598800084 |
| KWAZULU-NATAL | S. S. | 15988 | 58 | NOFS0000001598800085 |
| KWAZULU-NATAL | FS | 15988 | 98 | NOFS0000001598800086 |
| KWAZULU-NATAL | FS | 15988 | 87 | N0FS00000001598800087 |
| KWAZULU-NATAL | FS | 15988 | 88 | N0FS00000001598800088 |
| KWAZULU-NATAL | FS | 15988 | 68 | N0FS00000001598800089 |
| KWAZULU-NATAL | SS : | 15988 | 06 | N0FS00000001598800090 |
| KWAZULU-NATAL | F5 | 15988 | I.A. | NOF50000001598800091 |
| KWAZULU-NATAL | ٠ | 15988 | 92 | NOF50000001598800092 |
| KW/AZULU-NATAL | 2 2 | 15088 | 70 | NOFSOCOCOCOTS98800093 |
| MWAZULU-INATAL | 2 2 | 15000 | 30 | NOFSCOOOCOLESSSOOOS4 |
| KWAZULU-NATAL | 2 12 | 15988 | 96 | NOFSOCOCOCCESSESSOCOSS |
| KWAZULU-NATAL | FS | 15988 | 97 | NOFS0000001598800097 |
| KWAZULU-NATAL | - S- | 15988 | 86 | NOFS00000001598800098 |
| KWAZULU-NATAL | S. | 15988 | 66 | NOFS0000001598800099 |
| KWAZULU-NATAL | FS | 15988 | 100 | N0FS00000001598800100 |
| KWAZULU-NATAL | FS | 15988 | 101 | N0FS00000001598800101 |
| KWAZULU-NATAL | FS | 15988 | 102 | N0FS00000001598800102 |
| KWAZULU-NATAL | FS | 15988 | 104 | N0FS00000001598800104 |
| KWAZULU-NATAL | FS | 15988 | 105 | N0FS00000001598800105 |
| KWAZULU-NATAL | FS | 15988 | 106 | N0FS00000001598800106 |
| KWAZULU-NATAL | FS | 15988 | 107 | N0FS00000001598800107 |
| KWAZULU-NATAL | FS | 15988 | 108 | N0FS00000001598800108 |
| KWAZULU-NATAL | FS | 15988 | 109 | N0FS00000001598800109 |
| KWAZULU-NATAL | FS | 15988 | 110 | N0FS00000001598800110 |
| KWAZULU-NATAL | FS | 15988 | 111 | N0FS00000001598800111 |
| KWAZULU-NATAL | FS | 15988 | 112 | N0FS00000001598800112 |
| KWAZULU-NATAL | FS | 15988 | 113 | N0FS00000001598800113 |
| KWAZULU-NATAL | FS | 15988 | 114 | N0FS00000001598800114 |
| KWAZULU-NATAL | 5 | 15988 | 115 | NOFS0000001598800115 |
| KWAZULU-NATAL | 2 1 | 15988 | 116 | NOFSUGUOUULS988001.16 |
| KWAZULU-NATAL | 2 5 | 15988 | 11/ | NOFS000000159880011/ |
| KWAZULU-NATAL | 2 2 | 15988 | 118 | NOFSOCIOUNITES 800118 |
| MWAZULU-INATAL | 2 2 | 15300 | 1130 | NOFSCOOOCOLESSOOULS |
| KWAZULU-NATAL | 2 2 | 15988 | 120 | NOFSOCIOUNITES 8800120 |
| KWAZULU-NATAL | 2 2 | 15988 | 122 | NOESOOOOOTS 98800122 |
| KWAZULU-NATAL | FS | 15988 | 123 | NOFS0000001598800123 |
| KWAZULU-NATAL | FS | 15988 | 124 | N0FS00000001598800124 |
| KWAZULU-NATAL | FS | 15988 | 125 | N0FS00000001598800125 |
| KWAZULU-NATAL | FS | 15988 | 126 | N0FS00000001598800126 |
| KWAZULU-NATAL | FS | 15988 | 127 | N0FS00000001598800127 |
| KWAZULU-NATAL | FS | 15988 | 128 | N0FS00000001598800128 |
| KWAZULU-NATAL | FS | 15988 | 129 | N0FS00000001598800129 |
| KWAZULU-NATAL | FS | 15988 | 130 | NOFS00000001598800130 |
| KWAZULU-NATAL | FS | 15988 | 131 | N0FS00000001598800131 |
| KWAZULU-NATAL | -FS | 15988 | 132 | N0FS00000001598800132 |
| KWAZULU-NATAL | FS | 15988 | 133 | N0FS00000001598800133 |
| KWAZULU-NATAL | FS | 15988 | 134 | N0FS00000001598800134 |
| KWAZULU-NATAL | SS : | 17968 | 0 | N0FS00000001796800000 |
| KWAZULU-NATAL | FS | 18014 | 0 | N0FS00000001801400000 |
| KWAZULU-NATAL | FS | 18045 | 0 | N0FS00000001804500000 |
| KWAZULU-NATAL | FS | 18045 | 1 | N0FS0000001804500001 |
| KWAZULU-NATAL | FS | 18045 | 2 | N0FS00000001804500002 |

NGGS0000001159950
NGGS0000001159950
NGGS0000000159950
NGGS0000000159950
NGGS0000000159950
NGGS0000000159950
NGGS0000000159950
NGGS0000000157930
NGGS0000000157930
NGGS0000000157930
NGGS000000157930
NGGS0000000157930
NGGS0000000157930
NGGS0000000157930
NGGS0000000157930
NGGS0000000157930
NGGS0000000157930
NGGS0000000157930
NGGS0000000157930

| NGGS0000001157930 | NGGS00000001157930 | NGGS00000001155950 | NGGS00000001155950 | NGGS0000000118730 | NGGS0000000119750 | NGGS0000000119560 | NGGS0000000119510 | NGGS0000000119510 | NGGS0000000119510 | NGGS0000000119510

KwaZulu-Natal

| DDOWNEE | TOIGTON DICTOICT | BEGISTBATION DISTRICT FARM NIMBER BORTION NIMBER | 3005 181 | DDOMINGE | PEGISTBATION DISTRICT | EADAM MILITABE |
|---------------|------------------|--|-------------------------|---------------|-----------------------|----------------|
| JA. | FS | 18112 C | NOFSOOC | KWAZULU-NATAL | GS GS | |
| KWAZULU-NATAL | FS | 18112 | N0FS0000001811200001 | KWAZULU-NATAL | GS | |
| KWAZULU-NATAL | FS | 18112 | N0FS0000001811200002 | KWAZULU-NATAL | 65 | |
| KWAZULU-NATAL | FS | 18304 | N0FS0000001830400000 | KWAZULU-NATAL | 65 | |
| KWAZULU-NATAL | FS | 18304 | . N0FS00000001830400001 | KWAZULU-NATAL | 65 | |
| KWAZULU-NATAL | FS | 18305 | N0FS0000001830500000 | KWAZULU-NATAL | GS | |
| KWAZULU-NATAL | FS | 18379 | N0FS0000001837900000 | KWAZULU-NATAL | GS | |
| KWAZULU-NATAL | FS | 18526 | N0FS0000001852600000 | KWAZULU-NATAL | GS | |
| KWAZULU-NATAL | E | 1230 | NOFT00000000123000000 | KWAZULU-NATAL | GS | |
| KWAZULU-NATAL | E | 1230 | NOFT00000000123000001 | KWAZULU-NATAL | GS | |
| KWAZULU-NATAL | Ħ | 1230 2 | N0FT0000000123000002 | KWAZULU-NATAL | GS | |
| KWAZULU-NATAL | E | 1230 | N0FT0000000123000004 | KWAZULU-NATAL | GS | |
| KWAZULU-NATAL | E | 1230 | N0FT0000000123000005 | KWAZULU-NATAL | GS | |
| KWAZULU-NATAL | Н | | 6 N0FT0000000123000006 | KWAZULU-NATAL | GS | |
| KWAZULU-NATAL | Н | 1337 | N0FT0000000133700001 | KWAZULU-NATAL | GS | |
| KWAZULU-NATAL | E | 1337 | NOFT00000000133700002 | KWAZULU-NATAL | GS | |
| KWAZULU-NATAL | FT | 1337 3 | NOFT00000000133700003 | KWAZULU-NATAL | GS | |
| KWAZULU-NATAL | FT | 1337 | N0FT00000000133700004 | KWAZULU-NATAL | GS | |
| KWAZULU-NATAL | FT | 1337 | NOFT0000000133700005 | KWAZULU-NATAL | 65 | |
| KWAZULU-NATAL | FT | | 4 N0FT00000000183400004 | KWAZULU-NATAL | 65 | |
| KWAZULU-NATAL | Н | 1834 | 5 N0FT00000000183400005 | KWAZULU-NATAL | 65 | |
| KWAZULU-NATAL | Ħ | | 9 N0FT0000000183400009 | KWAZULU-NATAL | 65 | |
| KWAZULU-NATAL | FT | 1834 10 | NOFT0000000183400010 | KWAZULU-NATAL | 65 | |
| KWAZULU-NATAL | Ħ | 1834 16 | NOFT0000000183400016 | KWAZULU-NATAL | 65 | |
| KWAZULU-NATAL | FT | 1834 17 | NOFT00000000183400017 | KWAZULU-NATAL | 99 | |
| KWAZULU-NATAL | Ħ | 1834 19 | NOFT00000000183400019 | KWAZULU-NATAL | 65 | |
| KWAZULU-NATAL | Ħ | 2164 | . N0FT00000000216400001 | KWAZULU-NATAL | 65 | |
| KWAZULU-NATAL | H | 2164 2 | N0FT00000000216400002 | KWAZULU-NATAL | 65 | |
| KWAZULU-NATAL | Н | 2164 | N0FT00000000216400004 | KWAZULU-NATAL | 65 | |
| KWAZULU-NATAL | FT | 2164 | NOFT0000000016400007 | KWAZULU-NATAL | 65 | |
| KWAZULU-NATAL | FT | 2164 11 | . NOFT00000000216400011 | KWAZULU-NATAL | GS | |
| KWAZULU-NATAL | FT | 2601 | NOFT00000000260100000 | KWAZULU-NATAL | GS | |
| KWAZULU-NATAL | FT | 2955 | NOFT00000000295500000 | KWAZULU-NATAL | GS GS | |
| KWAZULU-NATAL | FT | 2955 | N0FT00000000295500001 | KWAZULU-NATAL | GS | |
| KWAZULU-NATAL | FT | 3147 | NOFT00000000314700000 | KWAZULU-NATAL | GS | |
| KWAZULU-NATAL | FT | 3147 | N0FT00000000314700001 | KWAZULU-NATAL | GS | |
| KWAZULU-NATAL | Ħ | 3147 | NOFT00000000314700005 | KWAZULU-NATAL | GS | |
| KWAZULU-NATAL | Ħ | | - 2 | KWAZULU-NATAL | GS | |
| KWAZULU-NATAL | Ħ | | | KWAZULU-NATAL | GS | |
| KWAZULU-NATAL | E | 3147 12 | _ | KWAZULU-NATAL | GS | |
| KWAZULU-NATAL | E | 9732 | N0FT00000000973200002 | KWAZULU-NATAL | GS | |
| KWAZULU-NATAL | E | 10786 | NOFT00000001078600000 | KWAZULU-NATAL | GS | |
| KWAZULU-NATAL | Ħ | | | KWAZULU-NATAL | 65 | |
| KWAZULU-NATAL | Ħ | | 0 N0FT0000001099500000 | KWAZULU-NATAL | GS | |
| KWAZULU-NATAL | Œ | 11211 | NOFT0000001121100000 | KWAZULU-NATAL | GS | |
| KWAZULU-NATAL | Ħ | 11257 | NOFT0000001125700000 | KWAZULU-NATAL | GS | |
| KWAZULU-NATAL | FT | 11257 | NOFT00000001125700002 | KWAZULU-NATAL | GS | |
| KWAZULU-NATAL | FT | 11257 | NOFT0000001125700003 | KWAZULU-NATAL | GS | |
| KWAZULU-NATAL | Н | 11257 | NOFT0000001125700004 | KWAZULU-NATAL | GS | |
| KWAZULU-NATAL | Ħ | 11660 | NOFT0000001166000000 | KWAZULU-NATAL | GS | |
| KWAZULU-NATAL | FT | 11660 | . NOFT00000001166000001 | KWAZULU-NATAL | GS | |
| KWAZULU-NATAL | FI | 12289 | NOFT0000001228900000 | KWAZULU-NATAL | 95 | |
| KWAZULU-NATAL | FT | 12289 | NOFT0000001228900002 | KWAZULU-NATAL | GS | |
| KWAZULU-NATAL | FT | | | KWAZULU-NATAL | GS | |
| KWAZULU-NATAL | E | 12289 | 6 N0FT00000001228900006 | KWAZULU-NATAL | GS | |
| | | | | | | |

| ODE | PROVINCE | REGISTRATION DISTRICT | FARM NUMBER | PORTION NUMBER | LPI CODE |
|-------------|----------------|-----------------------|-------------|----------------|-----------------------|
| 1228900007 | KWAZULU-NATAL | 65 | 12040 | | |
| 1242600000 | KWAZULU-NATAL | GS | 12040 | 1 | N0GS00000001204000001 |
| 1242600001 | KWAZULU-NATAL | GS | 12040 | 2 | N0GS00000001204000002 |
| 1302500001 | KWAZULU-NATAL | GS | 12041 | 0 | 2 |
| 1302500005 | KWAZULU-NATAL | 65 | 12042 | 0 | |
| 1302500006 | KWAZULU-NATAL | GS | 12117 | 0 | |
| 1302500009 | KWAZULU-NATAL | GS | 12117 | 1 | N0GS00000001211700001 |
| 1302500014 | KWAZULU-NATAL | GS | 12117 | 2 | |
| 1302600008 | KWAZULU-NATAL | GS | 11047 | 0 | |
| 1302600012 | KWAZULU-NATAL | GS | 11047 | 1 | N0GS00000001104700001 |
| 1375000000 | KWAZULU-NATAL | GS | 11047 | 2 | |
| 1390800000 | KWAZULU-NATAL | GS | 11047 | 3 | N0GS00000001104700003 |
| 1398100000 | KWAZULU-NATAL | GS | 11048 | 0 | |
| 1500000000 | KWAZULU-NATAL | GS | 11064 | 0 | |
| 1546400000 | KWAZULU-NATAL | GS | 11081 | 0 | N0GS0000001108100000 |
| 1596900000 | KWAZULU-NATAL | GS | 11083 | 0 | N0GS0000001108300000 |
| 1596900001 | KWAZULU-NATAL | GS | 11084 | 0 | N0GS00000001108400000 |
| 1744400000 | KWAZULU-NATAL | GS | 11087 | 0 | N0GS0000001108700000 |
| 1744400001 | KWAZULU-NATAL | 65 | 11088 | 0 | N0GS0000001108800000 |
| 1776300000 | KWAZULU-NATAL | 65 | 11089 | 0 | |
| 1829800000 | KWAZULU-NATAL | 65 | 11089 | I | N0GS00000001108900001 |
| 1832500000 | KWAZULU-NATAL | 65 | 11089 | 2 | N0GS00000001108900002 |
| 00006400008 | KWAZULU-NATAL | 65 | 11090 | 0 | N0GS0000001109000000 |
| 0237700000 | KWAZULU-NATAL | 65 | 11141 | 0 | N0GS00000001114100000 |
| 0237700001 | KWAZULU-NATAL | GS | 11142 | 0 | |
| 0852900000 | KWAZULU-NATAL | GS | 11143 | 0 | N0GS0000001114300000 |
| 0124200007 | KWAZULU-NATAL | GS | 11184 | 0 | _ |
| 0124200008 | KWAZULU-NATAL | GS | 11185 | 0 | |
| 0124300000 | KWAZULU-NATAL | GS | 11185 | | |
| 0124300004 | KWAZULU-NATAL | GS | 11185 | 2 | |
| 0124300005 | KWAZULU-NATAL | gs | 11185 | 3 | |
| 0124500000 | KWAZULU-NATAL | GS | 11185 | | |
| 112450001 | KWAZUI U-NATAI | SB | 11185 | 9 | 1 |
| 0124500002 | KWAZULU-NATAL | GS | 11185 | 7 | _ |
| 0124500003 | KWAZULU-NATAL | GS | 11185 | 8 | |
| 0124500004 | KWAZULU-NATAL | GS | 11186 | | |
| 0124500005 | KWAZULU-NATAL | GS | 11186 | 1 | N0GS00000001118600001 |
| 0124500006 | KWAZULU-NATAL | GS | 11198 | 0 | N0GS00000001119800000 |
| 0124500007 | KWAZULU-NATAL | GS | 11208 | 0 | |
| 0124500008 | KWAZULU-NATAL | GS | 11208 | 1 | N0GS00000001120800001 |
| 0124500009 | KWAZULU-NATAL | GS | 11208 | 2 | N0GS00000001120800002 |
| 0124500010 | KWAZULU-NATAL | GS GS | 11238 | 0 | - 3 |
| 0124500011 | KWAZULU-NATAL | 65 | 11238 | T . | N0GS00000001123800001 |
| 0124500012 | KWAZULU-NATAL | 65 | 11239 | 0 | |
| 0124500016 | KWAZULU-NATAL | 65 | 11448 | 0 | |
| 0124500017 | KWAZULU-NATAL | 65 | 11544 | 0 | N0GS00000001154400000 |
| 0124500018 | KWAZULU-NATAL | 65 | 11545 | 0 | N0GS00000001154500000 |
| 0124500019 | KWAZULU-NATAL | 89 | 11546 | 1 | |
| 0124500020 | KWAZULU-NATAL | 65 | 11549 | 0 | N0GS00000001154900000 |
| 0124500021 | KWAZULU-NATAL | 65 | 11550 | 0 | |
| 0124500022 | KWAZULU-NATAL | 65 | 11551 | 0 | |
| 0124500023 | KWAZULU-NATAL | GS | 11552 | 0 | N0GS00000001155200000 |
| 0124500024 | KWAZULU-NATAL | GS | 11553 | 0 | |
| 0124500025 | KWAZULU-NATAL | GS | 11553 | 1 | N0GS00000001155300001 |
| 0124500026 | KWAZULU-NATAL | SĐ | 11553 | 2 | N0GS00000001155300002 |
| | | | | | |

| PROVINCE | REGISTRATION DISTRICT FARM NUMBER | | PORTION NUMBER | LPI CODE |
|----------------|-----------------------------------|-------|----------------|------------------------|
| KWAZULU-NATAL | Ħ | | 7 | N0FT00000001228900007 |
| KWAZULU-NATAL | FT | 12426 | 0 | N0FT00000001242600000 |
| KWAZULU-NATAL | FT | 12426 | 1 | N0FT00000001242600001 |
| KWAZULU-NATAL | FT | 13025 | 1 | N0FT00000001302500001 |
| KWAZULU-NATAL | FT | 13025 | 5 | NOFT00000001302500005 |
| KWAZULU-NATAL | FT | 13025 | 9 | NOFT00000001302500006 |
| KWAZULU-NATAL | FT | 13025 | 6 | N0FT00000001302500009 |
| KWAZULU-NATAL | FT | 13025 | 14 | N0FT00000001302500014 |
| KWAZULU-NATAL | E | 13026 | 8 | N0FT00000001302600008 |
| KWAZULU-NATAL | FT | 13026 | 12 | N0FT00000001302600012 |
| KWAZULU-NATAL | FT | 13750 | 0 | NOFT00000001375000000 |
| KWAZULU-NATAL | Ħ | 13908 | 0 | N0FT00000001390800000 |
| KWAZULU-NATAL | FT | 13981 | 0 | NOFT00000001398100000 |
| KWAZULU-NATAL | Ħ | 15000 | 0 | N0FT00000001500000000 |
| KWAZULU-NATAL | FI | 15464 | 0 | N0FT00000001546400000 |
| KWAZULU-NATAL | FT | 15969 | 0 | NOFT00000001596900000 |
| KWAZULU-NATAL | FT | 15969 | 1 | NOFT00000001596900001 |
| KWAZULU-NATAL | FT | 17444 | 0 | N0FT00000001744400000 |
| KWAZULU-NATAL | Ħ | 17444 | 1 | N0FT00000001744400001 |
| KWAZULU-NATAL | FT | 17763 | 0 | NOFT00000001776300000 |
| KWAZULU-NATAL | FT | 18298 | 0 | NOFT00000001829800000 |
| KWAZULU-NATAL | FT | 18325 | 0 | NOFT00000001832500000 |
| KWAZULU-NATAL | FU | 964 | 8 | N0FU000000000096400008 |
| KWAZULU-NATAL | GR | 2377 | 0 | NOGR00000000237700000 |
| KWAZULU-NATAL | GR | 2377 | 1 | N0GR00000000237700001 |
| KWAZULU-NATAL | GR | 8529 | 0 | N0GR00000000852900000 |
| KWAZULU-NATAL | GS | 1242 | 7 | N0GS00000000124200007 |
| KWAZULU-NATAL | GS | 1242 | 8 | N0GS00000000124200008 |
| KWAZULU-NATAL | GS | 1243 | 0 | N0GS00000000124300000 |
| KWAZULU-NATAL | GS | 1243 | 4 | N0GS0000000124300004 |
| KWAZULU-NATAL | GS | 1243 | 5 | N0GS00000000124300005 |
| KWAZULU-NATAL | GS | 1245 | 0 | N0GS00000000124500000 |
| KWAZULU-NATAL | GS | 1245 | | N0GS00000000124500001 |
| KWAZULU-NATAL | GS | 1245 | 2 | N0GS00000000124500002 |
| KWAZULU-NATAL | es es | 1245 | m | N0GS00000000124500003 |
| KWAZULU-NATAL | GS | 1245 | 4 | N0GS00000000124500004 |
| KWAZULU-NATAL | GS | 1245 | 5 | N0GS00000000124500005 |
| KWAZULU-NATAL | GS | 1245 | 9 | N0GS00000000124500006 |
| KWAZULU-NATAL | SS U | 1245 | / | NOG 50000000124500007 |
| KWAZULU-NATAL | 90 | 1245 | 0 | NOGSOOOOOOOTZ4500008 |
| KWAZIIII.NATAI | S V | 12.45 |) L | NOGSOCOCOCIZ-150CCC |
| KWAZIIII-NATAI | SS SS | 1245 | 11 | NOGS0000000124500010 |
| KWAZUIII-NATAI | 65 | 1245 | 17 | NOGS0000000124500012 |
| KWAZUIU-NATAI | 65 | 1245 | 16 | N0GS00000000124500016 |
| KWAZULU-NATAL | 65 | 1245 | 17 | N0GS00000000124500017 |
| KWAZULU-NATAL | 65 | 1245 | 18 | N0GS00000000124500018 |
| KWAZULU-NATAL | 99 | 1245 | 19 | N0GS00000000124500019 |
| KWAZULU-NATAL | 99 | 1245 | 20 | N0GS00000000124500020 |
| KWAZULU-NATAL | 65 | 1245 | 21 | N0GS00000000124500021 |
| KWAZULU-NATAL | 65 | 1245 | 22 | N0GS00000000124500022 |
| KWAZULU-NATAL | 65 | 1245 | 23 | N0GS00000000124500023 |
| KWAZULU-NATAL | 65 | 1245 | 24 | N0GS00000000124500024 |
| KWAZULU-NATAL | GS | 1245 | 25 | N0GS00000000124500025 |
| KWAZULU-NATAL | es | 1245 | 26 | N0GS00000000124500026 |

| STRATION DISTRICT FARM NUMBER POP | FARM NUMBER PO | ORTION NIIMBER | IPLCODE | PROVINCE | REGISTRATION DISTRICT | FARM NUMBER | PORTION NUMBER | I PI CODE |
|-----------------------------------|----------------|----------------|------------------------|---------------|-----------------------|-------------|----------------|---------------------|
| GS | 1245 | 27 | N0GS00000000124500027 | KWAZULU-NATAL | GS | 553 | - | NOGS000000011553 |
| GS | 1253 | 0 | N0GS00000000125300000 | KWAZULU-NATAL | 65 | 11565 | O NC | N0GS000000011565 |
| GS | 1253 | 1 | N0GS00000000125300001 | KWAZULU-NATAL | GS | 11565 | 1 NC | N0GS000000011565 |
| GS | 1253 | 2 | N0GS00000000125300002 | KWAZULU-NATAL | 65 | 11565 | 2 NC | N0GS000000011565 |
| 65 | 1253 | 3 | N0GS00000000125300003 | KWAZULU-NATAL | GS | 17886 | 19 NC | N0GS000000017886 |
| GS GS | 1253 | 4 | N0GS00000000125300004 | KWAZULU-NATAL | GS | 17886 | | N0GS000000017886 |
| GS | 1253 | 5 | N0GS00000000125300005 | KWAZULU-NATAL | GS | 17886 | | N0GS000000017886 |
| GS | 1253 | 7 | N0GS00000000125300007 | KWAZULU-NATAL | GS | 17886 | 22 NC | N0GS000000017886 |
| GS | 1253 | 8 | N0GS00000000125300008 | KWAZULU-NATAL | GS | 17886 | 23 NC | N0GS000000017886 |
| GS | 1253 | 6 | N0GS00000000125300009 | KWAZULU-NATAL | GS | 17886 | 24 NC | N0GS000000017886 |
| GS | 1253 | 10 | N0GS00000000125300010 | KWAZULU-NATAL | GS | 17886 | 25 NG | N0GS000000017886 |
| GS | 1253 | 11 | N0GS00000000125300011 | KWAZULU-NATAL | GS | 17886 | 26 NG | N0GS000000017886 |
| GS | 1253 | 12 | N0GS00000000125300012 | KWAZULU-NATAL | GS | 17886 | 27 NC | N0GS000000017886 |
| GS | 1253 | 13 | N0GS00000000125300013 | KWAZULU-NATAL | GS | 17886 | | N0GS000000017886 |
| GS | 1253 | 14 | N0GS00000000125300014 | KWAZULU-NATAL | GS | 17886 | | N0GS000000017886 |
| GS | 1253 | 15 | N0GS00000000125300015 | KWAZULU-NATAL | GS | 17886 | | N0GS000000017886 |
| GS | 1253 | 16 | N0GS00000000125300016 | KWAZULU-NATAL | GS | 17886 | | N0GS000000017886 |
| GS | 1253 | 17 | N0GS00000000125300017 | KWAZULU-NATAL | GS | 17886 | | N0GS000000017886 |
| GS | 1253 | 18 | N0GS00000000125300018 | KWAZULU-NATAL | GS | 17886 | _ | N0GS000000017886 |
| 65 | 1253 | 19 | N0GS00000000125300019 | KWAZULU-NATAL | GS | 17886 | | N0GS000000017886 |
| GS | 1253 | 20 | N0GS00000000125300020 | KWAZULU-NATAL | GS | 17886 | | N0GS000000017886 |
| GS | 1253 | 21 | N0GS00000000125300021 | KWAZULU-NATAL | GS | 17886 | | N0GS000000017886 |
| GS | 1253 | 22 | N0GS00000000125300022 | KWAZULU-NATAL | GS | 17886 | | N0GS000000017886 |
| GS | 1253 | 23 | N0GS00000000125300023 | KWAZULU-NATAL | GS | 17886 | 38 NC | N0GS000000017886 |
| 65 | 1253 | 24 | N0GS00000000125300024 | KWAZULU-NATAL | 65 | 17886 | | N0GS000000017886 |
| 65 | 1253 | 25 | N0GS00000000125300025 | KWAZULU-NATAL | GS | 17886 | | N0GS000000017886 |
| GS | 1253 | 26 | N0GS00000000125300026 | KWAZULU-NATAL | GS | 17886 | | N0GS000000017886 |
| GS | 1253 | 27 | N0GS00000000125300027 | KWAZULU-NATAL | GS | 17935 | | N0GS000000017935 |
| GS | 1253 | 28 | N0GS00000000125300028 | KWAZULU-NATAL | GS | 17936 | O | N0GS000000017936 |
| GS | 1253 | 29 | N0GS00000000125300029 | KWAZULU-NATAL | GS | 17964 | | N0GS000000017964 |
| GS | 1253 | 30 | N0GS000000000125300030 | KWAZULU-NATAL | 65 | 17965 | | N0GS000000017965 |
| GS | 1253 | 31 | N0GS00000000125300031 | KWAZULU-NATAL | GS | 17966 | | NOGS00000017966 |
| GS | 1253 | 32 | N0GS000000000125300032 | KWAZULI-NATAL | GS | 179671 | C | N0GS000000017967 |
| GS | 1253 | 33 | N0GS0000000125300033 | KWAZULU-NATAL | GS | 17968 | | NOGS000000017968 |
| GS | 1254 | C | N0GS00000000125400000 | KWAZUIU-NATAI | GS | 17968 | N | N0GS000000017968 |
| GS | 1254 | 1 | N0GS00000000125400001 | KWAZULU-NATAL | GS | 17968 | 2 8 | N0GS000000017968 |
| GS | 1254 | 2 | N0GS00000000125400002 | KWAZULU-NATAL | GS | 17968 | 3 NC | N0GS000000017968 |
| GS | 1254 | 3 | N0GS00000000125400003 | KWAZULU-NATAL | GS | 17968 | 4 NC | N0GS000000017968 |
| GS | 1254 | 4 | N0GS00000000125400004 | KWAZULU-NATAL | GS | 17968 | S NG | N0GS000000017968 |
| GS | 1254 | 5 | N0GS00000000125400005 | KWAZULU-NATAL | GS | 17968 | 0N 9 | N0GS000000017968 |
| GS | 1254 | 9 | N0GS00000000125400006 | KWAZULU-NATAL | GS | 17968 | N 8 | N0GS000000017968 |
| GS | 1254 | 7 | N0GS00000000125400007 | KWAZULU-NATAL | GS | 17968 | | N0GS000000017968 |
| GS | 1254 | 80 | N0GS00000000125400008 | KWAZULU-NATAL | GS | 17968 | | N0GS000000017968 |
| GS | 1254 | 6 | N0GS00000000125400009 | KWAZULU-NATAL | GS | 17968 | | N0GS000000017968 |
| 65 | 1254 | 10 | N0GS00000000125400010 | KWAZULU-NATAL | GS | 17968 | 38 NC | N0GS000000017968 |
| GS | 1254 | 12 | N0GS00000000125400012 | KWAZULU-NATAL | GS | 17968 | 39 NC | N0GS000000017968 |
| 65 | 1254 | 13 | N0GS00000000125400013 | KWAZULU-NATAL | GS | 17968 | 40 NC | NOGS000000017968 |
| GS | 1256 | 0 | N0GS00000000125600000 | KWAZULU-NATAL | GS | 17968 | 41 NC | N0GS000000017968 |
| GS | 1257 | 2 | N0GS00000000125700002 | KWAZULU-NATAL | GS | 17968 | | N0GS000000017968 |
| GS | 1257 | Э | N0GS00000000125700003 | KWAZULU-NATAL | GS | 17968 | - | N0GS000000017968 |
| GS | 1257 | īΩ | N0GS00000000125700005 | KWAZULU-NATAL | 65 | 17968 | | N0GS000000017968 |
| GS | 1257 | 9 | N0GS00000000125700006 | KWAZULU-NATAL | 65 | 17968 | | N0GS000000017968 |
| GS | 1257 | 7 | N0GS00000000125700007 | KWAZULU-NATAL | 65 | 17968 | - 1 | 065000000017968 |
| GS | 1257 | 80 | N0GS00000000125700008 | KWAZULU-NATAL | 65 | 17968 | 47 NC | NOGS0000000017968 |
| GS | 1257 | 6 | N0GS000000000125700009 | KWAZULU-NATAL | GS | 17968 | 48 NC | 48 N0GS000000017968 |
| | | | | | | | | |

| | DROVINCE | REGISTRATION DISTRICT | EARM NIIMBER | PORTION NI IMBER | IDICODE |
|---------|----------------|-----------------------|--------------|------------------|-------------------------|
| 5700010 | KWAZULU-NATAL | GS | 898 | FOR ION MOINDER | NOGS0000001796800049 |
| 5700012 | KWAZULU-NATAL | SS | 17968 | 50 | N0GS00000001796800050 |
| 5700013 | KWAZULU-NATAL | 65 | 17968 | 51 | N0GS00000001796800051 |
| 5700014 | KWAZULU-NATAL | 65 | 17968 | 53 | N0GS00000001796800053 |
| 5700015 | KWAZULU-NATAL | 65 | 17968 | 54 | N0GS00000001796800054 |
| 5700016 | KWAZULU-NATAL | 68 | 17968 | 52 | N0GS00000001796800055 |
| 5700019 | KWAZULU-NATAL | GS | 17968 | 56 | N0GS00000001796800056 |
| 5700020 | KWAZULU-NATAL | GS | 17968 | 57 | N0GS00000001796800057 |
| 5700021 | KWAZULU-NATAL | gs | 17973 | 0 | N0GS0000001797300000 |
| 5700022 | KWAZULU-NATAL | 25 | 18025 | 0 - | NOGS0000001802500000 |
| 5700024 | KWAZUITI-NATAI | SS SS | 18031 | 4 0 | NGS000000180310000 |
| 5700025 | KWAZULU-NATAL | SS | 18075 | 0 | N0GS0000001807500000 |
| 5700026 | KWAZULU-NATAL | GS | 18109 | 0 | N0GS00000001810900000 |
| 5700028 | KWAZULU-NATAL | GS | 18322 | 0 | N0GS00000001832200000 |
| 5700029 | KWAZULU-NATAL | GS | 18458 | 0 | N0GS00000001845800000 |
| 5700031 | KWAZULU-NATAL | GS | 18630 | 0 | N0GS00000001863000000 |
| 5700032 | KWAZULU-NATAL | GS | 18632 | 0 | N0GS00000001863200000 |
| 5700035 | KWAZULU-NATAL | GS | 18632 | 1 | N0GS00000001863200001 |
| 5700036 | KWAZULU-NATAL | GS | 18632 | 2 | N0GS00000001863200002 |
| 5700037 | KWAZULU-NATAL | 65 | 18632 | 3 | N0GS00000001863200003 |
| 5700040 | KWAZULU-NATAL | G\$ | 18632 | 4 | NOGS00000001863200004 |
| 5700041 | KWAZULU-NATAL | 65 | 18632 | S | N0GS00000001863200005 |
| 5700042 | KWAZULU-NATAL | 65 | 17968 | 52 | N0GS00000001796800052 |
| 2800000 | KWAZULU-NATAL | 65 | 15793 | 17 | N0GS00000001579300017 |
| 5800001 | KWAZULU-NATAL | 65 | 15793 | 23 | N0GS00000001579300023 |
| 5800002 | KWAZULU-NATAL | 65 | 15793 | 24 | N0GS00000001579300024 |
| 5800003 | KWAZULU-NATAL | 65 | 15818 | 0 | N0GS00000001581800000 |
| 5800006 | KWAZULU-NATAL | 65 | 15818 | Ħ | N0GS00000001581800001 |
| 2800007 | KWAZULU-NATAL | GS | 15853 | 0 | N0GS00000001585300000 |
| 2800008 | KWAZULU-NATAL | GS GS | 15858 | 0 | N0GS00000001585800000 |
| 6000089 | KWAZULU-NATAL | GS | 15858 | = | N0GS00000001585800001 |
| 5800010 | KWAZULU-NATAL | gs | 15976 | 0 | N0GS00000011597600000 |
| 5800012 | KWAZULU-NATAL | GS | 15976 | | N0GS0000001597600001 |
| 5800014 | KWAZULU-NATAL | es | 15976 | 2 | N0GS00000001597600002 |
| 5800015 | KWAZULU-NATAL | es es | 15976 | χ. | NOGS00000011597600003 |
| 5800016 | KWAZULU-INATAL | GS GS | 0/6CT | 4 0 | NOGS00000159760004 |
| 5800018 | KWAZULU-NATAL | 93 | 16037 | 5 - | NOGS0000001603/00000 |
| 2800021 | VWAZULU-NATAL | 85 | 16049 | 4 0 | NOGS0000001604800000 |
| 2000022 | MWAZOLO-IMATAL | 50 | 16049 | 0 - | NOCSOCOCOCOCI E04800001 |
| 5800025 | KWAZUIII-NATAI | 59 | 16048 | | NGS000001604800002 |
| 5800026 | KWAZUIU-NATAI | 98 | 16049 | 0 | NOGS0000001604900000 |
| 5800027 | KWAZULU-NATAL | SS | 16049 | | NOGS00000001604900001 |
| 5800028 | KWAZULU-NATAL | SS | 16049 | 2 | NOGS00000001604900002 |
| 5800029 | KWAZULU-NATAL | 95 | 16083 | 0 | NOGS00000001608300000 |
| 5800030 | KWAZULU-NATAL | 65 | 16083 | T | NOGS00000001608300001 |
| 5800031 | KWAZULU-NATAL | 65 | 16153 | 0 | N0GS00000001615300000 |
| 5800032 | KWAZULU-NATAL | 65 | 16190 | 0 | N0GS0000001619000000 |
| 5800033 | KWAZULU-NATAL | 65 | 16252 | 0 | N0GS00000001625200000 |
| 5800035 | KWAZULU-NATAL | GS | 16252 | 1 | N0GS00000001625200001 |
| 5800036 | KWAZULU-NATAL | 65 | 16271 | 0 | N0GS00000001627100000 |
| 5800037 | KWAZULU-NATAL | 65 | 16673 | 0 | N0GS00000001667300000 |
| 5800042 | KWAZULU-NATAL | 68 | 16674 | 0 | NOGS00000001667400000 |
| 5800043 | KWAZULU-NATAL | SB | 16675 | 0 | O NOGS00000001667500000 |

| WWAZULU-MATA GS 1257 10 M MGSGORDODD12/200011 WWAZULU-MATA GS 1257 11 MGSGORDODD12/200012 WWAZULU-MATA GS 1257 11 MGSGORDODD12/200012 WWAZULU-MATA GS 1257 14 MGSGORDODD12/200012 WWAZULU-MATA GS 1257 15 MGSGORDODD12/200012 WWAZULU-MATA GS 1257 21 MGSGORDODD12/200012 WWAZULU-MATA GS 1257 21 MGSGORDODD012/200012 WWAZULU-MATA GS 1257 21 MGSGORDODD012/200012 WWAZULU-MATA GS 1257 21 MGSGORDODD012/200012 WWAZULU-MATA GS 1257 21 MG | | REGISTRATION DISTRICT FARM NUMBER | FARM NUMBER POF | PORTION NUMBER | LPI CODE |
|---|---------------|-----------------------------------|-----------------|----------------|------------------------|
| GS 1257 12 GS 1257 13 GS 1257 14 GS 1257 14 GS 1257 14 GS 1257 16 GS 1257 20 GS 1257 21 GS 1257 22 GS 1257 24 GS 1258 2 GS< | :WAZULU-NATAL | GS | 1257 | 10 | N0GS00000000125700010 |
| GS 1257 13 GS 1257 14 GS 1257 16 GS 1257 16 GS 1257 19 GS 1257 20 GS 1257 21 GS 1257 22 GS 1257 22 GS 1257 24 GS 1258 1 GS 1258 1 GS 1258 1 GS 1258 1 GS 1258 2 GS< | KWAZULU-NATAL | GS | 1257 | 12 | N0GS00000000125700012 |
| 65 1257 14 65 1257 15 65 1257 15 65 1257 16 65 1257 10 65 1257 21 65 1257 21 65 1257 22 65 1257 22 65 1257 22 65 1257 22 65 1257 22 65 1257 22 65 1257 22 65 1257 22 65 1257 22 65 1257 22 65 1257 24 65 1257 24 65 1257 24 65 1258 2 65 1258 2 65 1258 2 65 1258 1 65 1258 1 65< | KWAZULU-NATAL | 65 | 1257 | 13 | N0GS00000000125700013 |
| 65 1257 15 65 1257 16 65 1257 19 65 1257 20 65 1257 21 65 1257 22 65 1257 23 65 1257 23 65 1257 25 65 1257 26 65 1257 26 65 1257 22 65 1257 26 65 1257 26 65 1257 26 65 1257 27 65 1257 27 65 1257 27 65 1257 40 65 1258 1 65 1258 1 65 1258 1 65 1258 1 65 1258 1 65 1258 1 65 </td <td>KWAZULU-NATAL</td> <td>65</td> <td>1257</td> <td>14</td> <td>N0GS00000000125700014</td> | KWAZULU-NATAL | 65 | 1257 | 14 | N0GS00000000125700014 |
| 65 1257 16 65 1257 19 65 1257 20 65 1257 20 65 1257 21 65 1257 22 65 1257 24 65 1257 24 65 1257 28 65 1257 28 65 1257 28 65 1257 28 65 1257 28 65 1257 28 65 1257 28 65 1257 21 65 1258 21 65 1258 21 65 1258 4 65 1258 4 65 1258 1 65 1258 1 65 1258 1 65 1258 1 65 1258 1 65 <td>KWAZULU-NATAL</td> <td>GS</td> <td>1257</td> <td>15</td> <td>N0GS00000000125700015</td> | KWAZULU-NATAL | GS | 1257 | 15 | N0GS00000000125700015 |
| GS 1257 12 GS 1257 20 GS 1257 21 GS 1257 23 GS 1257 23 GS 1257 23 GS 1257 24 GS 1257 28 GS 1257 28 GS 1257 28 GS 1257 28 GS 1257 31 GS 1257 32 GS 1257 31 GS 1257 31 GS 1257 31 GS 1257 31 GS 1258 3 GS <td>KWAZULU-NATAL</td> <td>GS</td> <td>1257</td> <td>16</td> <td>N0GS00000000125700016</td> | KWAZULU-NATAL | GS | 1257 | 16 | N0GS00000000125700016 |
| 65 1257 20 65 1257 21 65 1257 21 65 1257 23 65 1257 23 65 1257 22 65 1257 26 65 1257 22 65 1257 22 65 1257 31 65 1257 32 65 1257 32 65 1257 31 65 1257 31 65 1257 32 65 1257 31 65 1257 41 65 1258 3 65 1258 3 65 1258 3 65 1258 3 65 1258 1 65 1258 1 65 1258 1 65 1258 2 65 <td>KWAZULU-NATAL</td> <td>GS</td> <td>1257</td> <td>19</td> <td>N0GS000000000125700019</td> | KWAZULU-NATAL | GS | 1257 | 19 | N0GS000000000125700019 |
| GS 1257 23 GS 1257 23 GS 1257 23 GS 1257 23 GS 1257 25 GS 1257 26 GS 1257 26 GS 1257 28 GS 1257 31 GS 1257 32 GS 1257 32 GS 1257 31 GS 1257 32 GS 1257 32 GS 1258 40 GS 1258 4 GS 1258 1 GS 1258 2 GS 1258 2 GS 1258 2 GS | KWAZULU-NATAL | GS | 1257 | 20 | N0GS00000000125700020 |
| GS 1.557 2.3 GS 1.257 2.3 GS 1.257 2.4 GS 1.257 2.4 GS 1.257 2.6 GS 1.257 2.8 GS 1.257 2.8 GS 1.257 3.1 GS 1.257 3.1 GS 1.257 4.1 GS 1.257 4.1 GS 1.257 4.2 GS 1.258 0 GS 1.258 1 GS 1.258 2 GS 1.258 2 GS 1.258 2 GS 1.258 2 < | WAZULU-NATAL | GS | 1257 | 21 | N0GS00000000125700021 |
| GS 1.557 2.8 GS 1.257 24 GS 1.257 25 GS 1.257 28 GS 1.257 28 GS 1.257 28 GS 1.257 31 GS 1.257 31 GS 1.257 37 GS 1.258 1 GS 1.258 2 GS 1.258 2 GS 1.258 2 GS 1.258 2 | KWAZULU-NATAL | GS | 1257 | 22 | N0GS00000000125700022 |
| GS 1257 24 GS 1257 25 GS 1257 25 GS 1257 26 GS 1257 29 GS 1257 31 GS 1257 31 GS 1257 32 GS 1257 32 GS 1257 40 GS 1257 40 GS 1257 41 GS 1258 1 GS 1258 2 GS | KWAZULU-NATAL | GS | 1257 | 23 | N0GS00000000125700023 |
| GS 1257 25 GS 1257 26 GS 1257 28 GS 1257 28 GS 1257 28 GS 1257 31 GS 1257 32 GS 1257 32 GS 1257 37 GS 1257 37 GS 1257 41 GS 1257 37 GS 1258 4 GS 1258 4 GS 1258 1 GS 1258 2 GS | WAZULU-NATAL | GS | 1257 | 24 | N0GS00000000125700024 |
| GS 1257 26 GS 1257 28 GS 1257 28 GS 1257 23 GS 1257 31 GS 1257 31 GS 1257 32 GS 1257 34 GS 1257 40 GS 1257 41 GS 1257 41 GS 1258 2 GS 1258 2 GS 1258 1 GS 1258 2 GS | KWAZULU-NATAL | GS | 1257 | 25 | N0GS00000000125700025 |
| GS 1257 28 GS 1257 29 GS 1257 31 GS 1257 31 GS 1257 32 GS 1257 34 GS 1257 40 GS 1257 40 GS 1257 41 GS 1258 4 GS 1258 1 GS 1258 2 GS | WAZULU-NATAL | GS | 1257 | 56 | N0GS00000000125700026 |
| GS 1257 29 GS 1257 31 GS 1257 32 GS 1257 32 GS 1257 33 GS 1257 34 GS 1257 40 GS 1257 41 GS 1258 41 GS 1258 4 GS 1258 1 GS 1258 2 GS 1258 3 GS | KWAZULU-NATAL | GS | 1257 | 28 | N0GS00000000125700028 |
| GS 1257 31 GS 1257 32 GS 1257 35 GS 1257 35 GS 1257 36 GS 1257 36 GS 1257 40 GS 1257 41 GS 1258 4 GS 1258 2 GS 1258 2 GS 1258 1 GS 1258 2 GS 1258 3 GS 1258 3 GS | KWAZULU-NATAL | GS | 1257 | 29 | N0GS000000000125700029 |
| GS 1257 32 GS 1257 35 GS 1257 36 GS 1257 37 GS 1257 40 GS 1257 40 GS 1257 41 GS 1258 40 GS 1258 1 GS 1258 2 GS 1258 3 GS 1258 3 GS | WAZULU-NATAL | GS | 1257 | 31 | N0GS00000000125700031 |
| 65 1557 35 65 1257 36 65 1257 40 65 1257 40 65 1257 41 65 1257 41 65 1257 40 65 1258 0 65 1258 0 65 1258 1 65 1258 1 65 1258 1 65 1258 1 65 1258 1 65 1258 1 65 1258 1 65 1258 2 65 1258 2 65 1258 2 65 1258 2 65 1258 2 65 1258 2 65 1258 2 65 1258 2 65 1258 3 65 | KWAZULU-NATAL | GS | 1257 | 32 | N0GS00000000125700032 |
| GS 1257 36 GS 1257 40 GS 1257 40 GS 1257 40 GS 1257 40 GS 1258 42 GS 1258 2 GS 1258 2 GS 1258 6 GS 1258 1 GS 1258 1 GS 1258 1 GS 1258 1 GS 1258 2 GS 1258 3 GS 1258 3 GS 1258 3 GS 1258 3 GS < | WAZULU-NATAL | GS | 1257 | 35 | N0GS00000000125700035 |
| GS 1257 37 GS 1257 40 GS 1257 41 GS 1258 41 GS 1258 1 GS 1258 2 GS 1258 2 GS 1258 2 GS 1258 7 GS 1258 8 GS 1258 1 GS 1258 1 GS 1258 1 GS 1258 2 GS 1258 3 GS 1258 3 GS 1258 3 GS 1258 3 GS <td< td=""><td>WAZULU-NATAL</td><td>65</td><td>1257</td><td>36</td><td>N0GS00000000125700036</td></td<> | WAZULU-NATAL | 65 | 1257 | 36 | N0GS00000000125700036 |
| GS 1257 40 GS 1257 41 GS 1258 42 GS 1258 0 GS 1258 1 GS 1258 2 GS 1258 2 GS 1258 8 GS 1258 8 GS 1258 1 GS 1258 1 GS 1258 1 GS 1258 1 GS 1258 2 GS 1258 3 GS 1258 3 GS 1258 3 GS 1258 3 GS | KWAZULU-NATAL | GS | 1257 | 37 | N0GS00000000125700037 |
| GS 1257 41 GS 1258 42 GS 1258 1 GS 1258 1 GS 1258 2 GS 1258 3 GS 1258 6 GS 1258 6 GS 1258 9 GS 1258 9 GS 1258 1 GS 1258 1 GS 1258 1 GS 1258 2 GS 1258 3 GS 1258 3 GS 1258 3 GS 1258 3 GS 1 | KWAZULU-NATAL | GS | 1257 | 40 | N0GS00000000125700040 |
| GS 1257 42 GS 1258 1 GS 1258 2 GS 1258 2 GS 1258 3 GS 1258 7 GS 1258 7 GS 1258 7 GS 1258 10 GS 1258 10 GS 1258 11 GS 1258 12 GS 1258 21 GS 1258 24 GS 1258 24 GS 1258 25 GS 1258 26 GS 1258 26 GS 1258 26 GS 1258 30 GS 1258 31 GS 1258 32 GS 1258 32 GS 1258 32 GS 1258 32 GS <td>WAZULU-NATAL</td> <td>GS</td> <td>1257</td> <td>41</td> <td>N0GS00000000125700041</td> | WAZULU-NATAL | GS | 1257 | 41 | N0GS00000000125700041 |
| GS 1258 0 GS 1258 1 GS 1258 2 GS 1258 6 GS 1258 6 GS 1258 7 GS 1258 8 GS 1258 8 GS 1258 1 GS 1258 1 GS 1258 1 GS 1258 2 GS 1258 3 GS 125 | KWAZULU-NATAL | GS | 1257 | 42 | N0GS00000000125700042 |
| GS 1228 1 GS 1258 2 GS 1258 6 GS 1258 6 GS 1258 7 GS 1258 7 GS 1258 9 GS 1258 10 GS 1258 14 GS 1258 14 GS 1258 21 GS 1258 21 GS 1258 24 GS 1258 26 GS 1258 27 GS 1258 31 GS 1258 31 GS 1258 32 GS 1258 32 GS 1258 32 GS 1258 32 GS <td>WAZULU-NATAL</td> <td>GS</td> <td>1258</td> <td>0</td> <td>N0GS00000000125800000</td> | WAZULU-NATAL | GS | 1258 | 0 | N0GS00000000125800000 |
| GS 1258 3 GS 1258 6 GS 1258 6 GS 1258 7 GS 1258 7 GS 1258 9 GS 1258 10 GS 1258 12 GS 1258 15 GS 1258 16 GS 1258 21 GS 1258 24 GS 1258 25 GS 1258 26 GS 1258 26 GS 1258 26 GS 1258 28 GS 1258 31 GS 1258 32 GS </td <td>WAZULU-NATAL</td> <td>GS</td> <td>1258</td> <td>1</td> <td>N0GS00000000125800001</td> | WAZULU-NATAL | GS | 1258 | 1 | N0GS00000000125800001 |
| GS 12.88 3 GS 12.88 6 GS 12.88 7 GS 12.88 7 GS 12.88 10 GS 12.88 10 GS 12.88 12 GS 12.88 14 GS 12.88 16 GS 12.88 24 GS 12.88 24 GS 12.88 24 GS 12.88 28 GS 12.88 30 GS 12.88 31 GS 12.88 32 GS 12.88 31 GS 12.88 31 GS 12.88 32 GS 12.88 31 GS 12.88 32 GS 12.88 32 GS 12.88 32 GS 12.88 32 GS 12.88 32 <td>WAZULU-NATAL</td> <td>GS</td> <td>1258</td> <td>2</td> <td>N0GS00000000125800002</td> | WAZULU-NATAL | GS | 1258 | 2 | N0GS00000000125800002 |
| GS 12.88 6 GS 12.88 7 GS 12.58 8 GS 12.58 10 GS 12.58 14 GS 12.58 14 GS 12.58 14 GS 12.58 21 GS 12.58 21 GS 12.58 22 GS 12.58 25 GS 12.58 25 GS 12.58 26 GS 12.58 30 GS 12.58 30 GS 12.58 30 GS 12.58 30 GS 12.58 31 GS 12.58 32 GS 12.58 33 GS 12.58 33 GS 12.58 36 GS 12.58 36 GS 12.58 36 GS 12.58 36 <td>WAZULU-NATAL</td> <td>GS 22</td> <td>1258</td> <td>m :</td> <td>N0GS0000000125800003</td> | WAZULU-NATAL | GS 22 | 1258 | m : | N0GS0000000125800003 |
| GS 1.288 8 GS 1.258 9 GS 1.258 10 GS 1.258 11 GS 1.258 14 GS 1.258 14 GS 1.258 16 GS 1.258 21 GS 1.258 21 GS 1.258 22 GS 1.258 26 GS 1.258 26 GS 1.258 26 GS 1.258 28 GS 1.258 30 GS 1.258 31 GS 1.258 31 GS 1.258 31 GS 1.258 32 GS 1.258 31 GS 1.258 32 GS 1.258 32 GS 1.258 32 GS 1.258 32 GS 1.258 32 </td <td>WAZULU-NATAL</td> <td>SS GS</td> <td>1258</td> <td>1 6</td> <td>N0GS0000000125800006</td> | WAZULU-NATAL | SS GS | 1258 | 1 6 | N0GS0000000125800006 |
| GS 1.288 9 GS 1.258 10 GS 1.258 1 GS 1.258 1 GS 1.258 1 GS 1.258 1 GS 1.258 2 GS 1.258 3 < | WAZULU-NATAL | SS | 1258 | / | N0GS0000000125800007 |
| GS 1.238 9 GS 1.258 10 GS 1.258 12 GS 1.258 14 GS 1.258 18 GS 1.258 18 GS 1.258 2 GS 1.258 24 GS 1.258 2 GS 1.258 2 GS 1.258 2 GS 1.258 2 GS 1.258 3 | WAZULU-NAIAL | S | 1258 | × (| N0G500000000125800008 |
| GS 1.238 1.0 GS 1.258 1.4 GS 1.258 1.4 GS 1.258 1.6 GS 1.258 1.6 GS 1.258 2.1 GS 1.258 2.2 GS 1.258 2.2 GS 1.258 2.6 GS 1.258 2.6 GS 1.258 2.7 GS 1.258 2.9 GS 1.258 3.0 GS 1.258 | WAZULU-NATAL | 5 5 | 1258 | 9 6 | NUGSUUUUUUUUTZS8UUUU9 |
| GS 1.2.5 1.2.4 GS 1.2.8 1.4 GS 1.2.8 1.6 GS 1.2.8 1.8 GS 1.2.8 2.1 GS 1.2.8 2.2 GS 1.2.8 2.2 GS 1.2.8 2.6 GS 1.2.8 2.8 GS 1.2.8 2.8 GS 1.2.8 3.0 GS 1.2.8 3.1 GS 1.2.8 3.2 GS 1.2.8 <td>WAZULU-NATAL</td> <td>62</td> <td>1258</td> <td>10</td> <td>NOGSCOOOCOCOCTO</td> | WAZULU-NATAL | 62 | 1258 | 10 | NOGSCOOOCOCOCTO |
| GS 1738 15 GS 1758 16 GS 1258 21 GS 1258 21 GS 1258 22 GS 1258 24 GS 1258 25 GS 1258 26 GS 1258 27 GS 1258 29 GS 1258 30 GS 1258 31 GS 1258 31 GS 1258 31 GS 1258 32 GS 1258 32 GS 1258 31 GS 1258 32 GS 1258 36 GS 1258 36 <t< td=""><td>WAZULU-NATAL</td><td>S S</td><td>1258</td><td>14</td><td>NOGS000000012380012</td></t<> | WAZULU-NATAL | S S | 1258 | 14 | NOGS000000012380012 |
| GS 1258 16 GS 1258 18 GS 1258 21 GS 1258 24 GS 1258 24 GS 1258 26 GS 1258 27 GS 1258 27 GS 1258 28 GS 1258 29 GS 1258 31 GS 1258 31 GS 1258 31 GS 1258 32 GS 1258 32 GS 1258 32 GS 1258 32 GS 1258 35 GS 1258 36 GS 1258 37 GS 1258 37 <t< td=""><td>WAZULU-NATAL</td><td>GS</td><td>1258</td><td>15</td><td>N0GS00000000125800015</td></t<> | WAZULU-NATAL | GS | 1258 | 15 | N0GS00000000125800015 |
| GS 1258 18 GS 1258 21 GS 1258 24 GS 1258 24 GS 1258 25 GS 1258 26 GS 1258 28 GS 1258 28 GS 1258 30 GS 1258 31 GS 1258 31 GS 1258 32 GS 1258 32 GS 1258 35 GS 1258 35 GS 1258 35 GS 1258 36 GS 1258 37 GS 1258 37 GS 1258 37 GS 1258 37 <t< td=""><td>WAZULU-NATAL</td><td>GS GS</td><td>1258</td><td>16</td><td>N0GS00000000125800016</td></t<> | WAZULU-NATAL | GS GS | 1258 | 16 | N0GS00000000125800016 |
| GS 1258 21 GS 1258 22 GS 1258 24 GS 1258 25 GS 1258 25 GS 1258 26 GS 1258 28 GS 1258 29 GS 1258 30 GS 1258 31 GS 1258 31 GS 1258 31 GS 1258 33 GS 1258 35 GS 1258 36 GS 1258 36 GS 1258 36 GS 1258 37 GS 1258 37 GS 1258 37 GS 1258 37 <t< td=""><td>WAZULU-NATAL</td><td>gs</td><td>1258</td><td>18</td><td>NOGS00000000125800018</td></t<> | WAZULU-NATAL | gs | 1258 | 18 | NOGS00000000125800018 |
| GS 1258 22 GS 1258 24 GS 1258 25 GS 1258 26 GS 1258 27 GS 1258 28 GS 1258 29 GS 1258 31 GS 1258 31 GS 1258 31 GS 1258 32 GS 1258 32 GS 1258 35 GS 1258 36 GS 1258 36 <t< td=""><td>WAZULU-NATAL</td><td>GS</td><td>1258</td><td>21</td><td>N0GS00000000125800021</td></t<> | WAZULU-NATAL | GS | 1258 | 21 | N0GS00000000125800021 |
| GS 1258 24 GS 1258 25 GS 1258 26 GS 1258 27 GS 1258 28 GS 1258 28 GS 1258 30 GS 1258 31 GS 1258 32 GS 1258 32 GS 1258 35 GS 1258 35 GS 1258 36 GS 1258 35 GS 1258 35 GS 1258 36 GS 1258 36 GS 1258 37 GS 1258 37 GS 1258 37 GS 1258 37 | WAZULU-NATAL | GS | 1258 | 22 | N0GS00000000125800022 |
| GS 1258 25 GS 1258 26 GS 1258 27 GS 1258 28 GS 1258 29 GS 1258 30 GS 1258 31 GS 1258 31 GS 1258 32 GS 1258 35 GS 1258 37 | WAZULU-NATAL | GS | 1258 | 24 | N0GS00000000125800024 |
| GS 1258 26 GS 1238 27 GS 1258 28 GS 1258 28 GS 1258 30 GS 1258 31 GS 1258 32 GS 1258 33 GS 1258 35 GS 1258 35 GS 1258 36 GS 1258 36 GS 1258 36 GS 1258 36 GS 1258 37 | WAZULU-NATAL | GS | 1258 | 25 | N0GS00000000125800025 |
| GS 1258 27 GS 1238 28 GS 1258 29 GS 1258 30 GS 1258 31 GS 1258 32 GS 1258 32 GS 1258 33 GS 1258 35 GS 1258 36 GS 1258 36 GS 1258 36 GS 1258 36 GS 1258 37 GS 1258 42 | WAZULU-NATAL | GS | 1258 | 56 | N0GS00000000125800026 |
| GS 1258 28 GS 1228 29 GS 1258 30 GS 1258 31 GS 1258 32 GS 1258 32 GS 1258 33 GS 1258 35 GS 1258 36 GS 1258 36 GS 1258 37 | WAZULU-NATAL | 65 | 1258 | 27 | N0GS00000000125800027 |
| GS 1258 29 GS 1258 30 GS 1258 31 GS 1258 32 GS 1258 32 GS 1258 35 GS 1258 35 GS 1258 35 GS 1258 35 GS 1258 37 GS 1258 37 GS 1258 37 GS 1258 37 GS 1258 42 | WAZULU-NATAL | GS | 1258 | 28 | N0GS00000000125800028 |
| GS 1258 30 GS 1258 31 GS 1258 32 GS 1258 33 GS 1258 35 GS 1258 36 GS 1258 36 GS 1258 36 GS 1258 37 GS 1258 37 GS 1258 37 GS 1258 42 | WAZULU-NATAL | GS | 1258 | 29 | N0GS00000000125800029 |
| GS 1258 31 GS 1258 32 GS 1258 33 GS 1258 35 GS 1258 36 GS 1258 36 GS 1258 37 GS 1258 42 | WAZULU-NATAL | GS | 1258 | 30 | |
| GS 1258 32 GS 1258 33 GS 1258 33 GS 1258 35 GS 1258 36 GS 1258 37 GS 1258 42 | WAZULU-NATAL | GS | 1258 | 31 | N0GS00000000125800031 |
| GS 1288 33 GS 1258 35 GS 1258 36 GS 1258 36 GS 1258 37 GS 1258 42 | WAZULU-NATAL | GS | 1258 | 32 | N0GS00000000125800032 |
| GS 1228 35 GS 1258 36 GS 128 36 GS 128 37 GS 128 42 | WAZULU-NATAL | GS | 1258 | 33 | N0GS00000000125800033 |
| GS 1228 36 GS 1228 37 GS 1258 42 | WAZULU-NATAL | GS | 1258 | 32 | N0GS00000000125800035 |
| GS 1258 37 1258 42 | WAZULU-NATAL | GS | 1258 | 36 | N0GS00000000125800036 |
| GS 1258 42 | WAZULU-NATAL | GS | 1258 | 37 | N0GS00000000125800037 |
| | WAZULU-NATAL | GS | 1258 | 42 | N0GS00000000125800042 |

| NCE | DECISTOATION DISTRICT FARM NITMARED | GABALIM MOLTON POPER | DIGABED | I PI CODE | DDOWINGE | TOTAL MOIT PETER | CADA MILAGOED | DEPOSITION IN INCITAGO | idos idi. |
|--------|-------------------------------------|----------------------|----------------|-----------------------|----------------|-----------------------|---------------|------------------------|-------------------|
| NATAL | AEGISINALION DISTRICT | _ | VOIVIDER AS | NOGSOOOOOO125800045 | KWAZIIII-NATAI | REGISTRATION DISTRICT | 16778 | - | NOGSOOOOOOTG |
| -NATAL | GS GS | 1258 | 46 | N0GS0000000125800046 | KWAZULU-NATAL | GS | 16778 | 2 | NOGS000000016 |
| -NATAL | GS | 1258 | 51 | N0GS00000000125800051 | KWAZULU-NATAL | 65 | 16842 | 0 | NOGS0000000168 |
| -NATAL | GS | 1258 | 56 | N0GS00000000125800056 | KWAZULU-NATAL | 65 | 16842 | 1 | NOGS0000000168 |
| -NATAL | 65 | 1258 | 58 | N0GS00000000125800058 | KWAZULU-NATAL | 65 | 16842 | 2 | NOGS00000000168 |
| -NATAL | 65 | 1258 | 09 | N0GS00000000125800060 | KWAZULU-NATAL | 65 | 16842 | 3 | NOGS00000000168 |
| -NATAL | GS | 1258 | 63 | N0GS00000000125800063 | KWAZULU-NATAL | GS | 16842 | 4 | NOGS0000000168 |
| -NATAL | GS | 1258 | 64 | N0GS00000000125800064 | KWAZULU-NATAL | GS | 16842 | 5 | NOGS00000000168 |
| -NATAL | GS | 1258 | 65 | N0GS00000000125800065 | KWAZULU-NATAL | GS | 16862 | 0 | N0GS00000000168 |
| -NATAL | GS | 1258 | 29 | N0GS00000000125800067 | KWAZULU-NATAL | SĐ | 16862 | 1 | NOGS0000000168 |
| -NATAL | GS | 1258 | 69 | N0GS00000000125800069 | KWAZULU-NATAL | GS | 16862 | 2 | NOGS0000000168 |
| -NATAL | GS | 1258 | 70 | N0GS00000000125800070 | KWAZULU-NATAL | GS | 16862 | 3 | NOGS0000000168 |
| -NATAL | GS | 1258 | 72 | N0GS00000000125800072 | KWAZULU-NATAL | GS | 16862 | 4 | NOGS0000000168 |
| -NATAL | GS | 1258 | 85 | N0GS00000000125800085 | KWAZULU-NATAL | GS | 16862 | 5 | N0GS0000000168 |
| -NATAL | | 1258 | 93 | N0GS00000000125800093 | KWAZULU-NATAL | GS | 16862 | _ | N0GS0000000168 |
| -NATAL | | 1258 | 96 | N0GS00000000125800096 | KWAZULU-NATAL | GS | 16862 | 7 | N0GS0000000168 |
| -NATAL | | 1258 | 98 | N0GS00000000125800098 | KWAZULU-NATAL | GS | 16862 | 8 | N0GS0000000168 |
| -NATAL | | 1258 | 66 | N0GS00000000125800099 | KWAZULU-NATAL | GS | 16862 | | N0GS0000000168 |
| -NATAL | | 1258 | 100 | N0GS00000000125800100 | KWAZULU-NATAL | 65 | 16862 | 10 | N0GS0000000168 |
| -NATAL | | 1258 | 102 | N0GS00000000125800102 | KWAZULU-NATAL | 59 | 16959 | 0 | N0GS0000000169 |
| -NATAL | | 1258 | 105 | N0GS00000000125800105 | KWAZULU-NATAL | 89 | 16959 | 1 | NOGS00000000169 |
| -NATAL | | 1258 | 107 | N0GS00000000125800107 | KWAZULU-NATAL | 89 | 16959 | 2 | NOGS00000000169 |
| -NATAL | | 1258 | 110 | N0GS00000000125800110 | KWAZULU-NATAL | GS | 16960 | 0 | N0GS00000000169 |
| -NATAL | | 1258 | 112 | N0GS00000000125800112 | KWAZULU-NATAL | \$9 | 17154 | 0 | N0GS000000017: |
| -NATAL | | 1258 | 115 | N0GS00000000125800115 | KWAZULU-NATAL | 65 | 17247 | 0 | N0GS0000000017. |
| -NATAL | | 1258 | 117 | N0GS00000000125800117 | KWAZULU-NATAL | 65 | 17247 | 1 | N0GS000000017. |
| -NATAL | GS | 1258 | 118 | N0GS00000000125800118 | KWAZULU-NATAL | GS | 17247 | 2 | N0GS00000000172 |
| -NATAL | GS | 1258 | 119 | N0GS00000000125800119 | KWAZULU-NATAL | GS | 17247 | 3 | N0GS0000000017 |
| -NATAL | 65 | 1258 | 120 | NOGS00000000125800120 | KWAZULU-NATAL | 65 | 17247 | 4 | N0GS0000000017. |
| -NATAL | 65 | 1258 | 122 | N0GS00000000125800122 | KWAZULU-NATAL | 65 | 17247 | 5 | N0GS0000000017. |
| -NATAL | GS | 1227 | 163 | N0GS00000000122700163 | KWAZULU-NATAL | GS | 17247 | 9 | N0GS0000000017. |
| -NATAL | GS | 1227 | 167 | N0GS00000000122700167 | KWAZULU-NATAL | GS | 17247 | 7 | N0GS0000000017; |
| -NATAL | GS | 1235 | 0 | N0GS00000000123500000 | KWAZULU-NATAL | GS | 17247 | 8 | N0GS0000000017; |
| -NATAL | GS | 1235 | 2 | N0GS00000000123500002 | KWAZULU-NATAL | GS | 17247 | 10 | N0GS00000000173 |
| -NATAL | GS | 1235 | 3 | N0GS00000000123500003 | KWAZULU-NATAL | GS | 17327 | 0 | N0GS0000000173 |
| -NATAL | GS | 1235 | 4 | N0GS00000000123500004 | KWAZULU-NATAL | GS | 17327 | 1 | N0GS00000000173 |
| -NATAL | GS | 1235 | 9 | N0GS00000000123500006 | KWAZULU-NATAL | GS | 17337 | 0 | N0GS00000000173 |
| -NATAL | GS | 1235 | 7 | N0GS00000000123500007 | KWAZULU-NATAL | GS | 17349 | 0 | N0GS000000017 |
| -NATAL | GS | 1235 | 8 | N0GS00000000123500008 | KWAZULU-NATAL | GS | 17349 | 2 | N0GS00000000173 |
| -NATAL | GS | 1235 | 6 | N0GS0000000123500009 | KWAZULU-NATAL | GS | 17539 | 0 | N0GS000000017 |
| -NATAL | GS | 1235 | 10 | N0GS0000000123500010 | KWAZULU-NATAL | GS | 17539 | 1 | N0GS0000000017 |
| -NATAL | GS | 1235 | 19 | N0GS0000000123500019 | KWAZULU-NATAL | GS | 17660 | 0 | N0GS00000000176 |
| -NATAL | GS | 1235 | 30 | N0GS0000000123500030 | KWAZULU-NATAL | 65 | 17665 | 0 | N0GS00000000176 |
| -NATAL | GS | 1235 | 36 | N0GS0000000123500036 | KWAZULU-NATAL | 65 | 17818 | 0 | N0GS00000000178 |
| -NATAL | GS | 1235 | 38 | N0GS0000000123500038 | KWAZULU-NATAL | 65 | 17866 | 0 | N0GS00000000178 |
| -NATAL | GS | 1235 | 42 | N0GS00000000123500042 | KWAZULU-NATAL | 65 | 17866 | 1 | N0GS00000000178 |
| -NATAL | GS | 1235 | 44 | N0GS00000000123500044 | KWAZULU-NATAL | 65 | 17866 | 4 | N0GS00000000178 |
| -NATAL | GS | 1235 | 45 | N0GS00000000123500045 | KWAZULU-NATAL | 65 | 17886 | 0 | N0GS00000000178 |
| -NATAL | GS | 1235 | 46 | N0GS0000000123500046 | KWAZULU-NATAL | 65 | 17886 | 2 | N0GS00000000178 |
| -NATAL | GS | 1235 | 47 | N0GS0000000123500047 | KWAZULU-NATAL | 65 | 17886 | 3 | N0GS00000000178 |
| -NATAL | GS | 1235 | 50 | N0GS0000000123500050 | KWAZULU-NATAL | 65 | 17886 | _ | N0GS00000000178 |
| -NATAL | es es | 1235 | 52 | N0GS00000000123500052 | KWAZULU-NATAL | 65 | 17886 | .S | N0GS0000000178 |
| -NATAL | GS | 1235 | 54 | N0GS00000000123500054 | KWAZULU-NATAL | GS | 17886 | 9 1 | NOGS00000000178 |
| -NATAL | GS | 1235 | 55 | N0GS00000000123500055 | KWAZULU-NATAL | GS | 17886 | | NOGS00000000178 |
| -NATAL | GS I | 1236 | - | N0GS00000000123600001 | KWAZULU-NATAL | GS | 17247 | | 9 NOGS0000000017. |

| PROVINCE | REGISTRATION DISTRICT | FARM NUMBER P | PORTION NUMBER | LPI CODE |
|---------------|-----------------------|---------------|----------------|------------------------|
| KWAZULU-NATAL | GS | 14793 | 0 | N0GS00000001479300000 |
| KWAZULU-NATAL | 65 | 14793 | 1 | N0GS00000001479300001 |
| KWAZULU-NATAL | 65 | 14820 | 0 | N0GS00000001482000000 |
| KWAZULU-NATAL | 65 | 14821 | 0 | N0GS00000001482100000 |
| KWAZULU-NATAL | 65 | 14821 | 1 | N0GS00000001482100001 |
| KWAZULU-NATAL | 65 | 14821 | 2 | N0GS00000001482100002 |
| KWAZULU-NATAL | 65 | 14855 | 1 | N0GS00000001485500001 |
| KWAZULU-NATAL | 65 | 1240 | 08 | N0GS00000000124000080 |
| KWAZULU-NATAL | 65 | 1242 | 1 | N0GS00000000124200001 |
| KWAZULU-NATAL | GS | 1242 | 3 | N0GS00000000124200003 |
| KWAZULU-NATAL | GS | 1242 | 4 | N0GS00000000124200004 |
| KWAZULU-NATAL | GS | 1242 | 5 | N0GS00000000124200005 |
| KWAZULU-NATAL | GS | 1911 | 10 | N0GS00000000191100010 |
| KWAZULU-NATAL | GS | 1911 | 11 | N0GS00000000191100011 |
| KWAZULU-NATAL | GS | 1911 | 13 | N0GS00000000191100013 |
| KWAZULU-NATAL | GS | 1911 | 14 | N0GS00000000191100014 |
| KWAZULU-NATAL | GS | 1911 | 15 | N0GS00000000191100015 |
| KWAZULU-NATAL | GS | 1911 | 16 | N0GS00000000191100016 |
| KWAZULU-NATAL | GS | 1911 | 17 | N0GS00000000191100017 |
| KWAZULU-NATAL | GS | 1911 | 18 | N0GS00000000191100018 |
| KWAZULU-NATAL | GS | 1919 | 0 | N0GS00000000191900000 |
| KWAZULU-NATAL | 65 | 1919 | 1 | N0GS00000000191900001 |
| KWAZULU-NATAL | GS | 1919 | 3 | N0GS00000000191900003 |
| KWAZULU-NATAL | GS | 1919 | 5 | N0GS00000000191900005 |
| KWAZULU-NATAL | 65 | 1919 | 9 | N0GS000000000191900006 |
| KWAZULU-NATAL | 65 | 1331 | 22 | N0GS00000000133100022 |
| KWAZULU-NATAL | 65 | 1911 | 6 | N0GS00000000191100009 |
| KWAZULU-NATAL | 65 | 1919 | 7 | N0GS00000000191900007 |
| KWAZULU-NATAL | 65 | 2070 | 0 | N0GS00000000207000000 |
| KWAZULU-NATAL | GS | 2132 | 2 | N0GS000000000213200002 |
| KWAZULU-NATAL | GS | 2384 | 3 | N0GS000000000238400003 |
| KWAZULU-NATAL | GS | 4128 | 2 | N0GS000000000412800002 |
| KWAZULU-NATAL | GS | 17886 | 8 | N0GS00000001788600008 |
| KWAZULU-NATAL | GS | 17886 | 6 | N0GS00000001788600009 |
| KWAZULU-NATAL | GS | 17886 | 10 | N0GS00000001788600010 |
| KWAZULU-NATAL | GS | 17886 | 11 | N0GS00000001788600011 |
| KWAZULU-NATAL | GS | 17886 | 12 | N0GS00000001788600012 |
| KWAZULU-NATAL | GS | 17886 | 13 | N0GS00000001788600013 |
| KWAZULU-NATAL | GS | 17886 | 14 | N0GS00000001788600014 |
| KWAZULU-NATAL | GS | 17886 | 15 | N0GS00000001788600015 |
| KWAZULU-NATAL | GS | 17886 | 16 | N0GS00000001788600016 |
| KWAZULU-NATAL | GS | 17886 | 17 | N0GS00000001788600017 |
| KWAZULU-NATAL | GS | 17886 | 18 | N0GS00000001788600018 |

| REGISTRATION DISTRICT FARM NUMBER PORTION NUMBER LPI CODE | | 1236 3 | 1236 4 | 1240 1 | S 3 NGSS000000124000003 | S 4 N0GS000000012400004 | 1240 5 | 1240 | 1240 8 | 12,40 | 1340 | 1240 12 | 1240 14 | 1240 15 | 1240 | 1240 17 | 1240 19 | 1240 20 | 1240 21 | 1240 22 | 1240 | 1240 | S 26 N0GS000000012400026 | 1240 27 | 1240 | 1240 | 1240 | S 1240 32 N0GS0000000124000032 | 1240 | 1240 | S 1240 35 N0GS0000000124000035 | 1240 | 1240 | S 40 N0GS0000000124000040 | 1240 41 | 1240 | 1240 44 | 1240 45 | 1240 48 | 1240 50 | 1240 54 | 1240 57 | 1240 58 | 1240 60 | 1240 61 | 1240 62 | 1240 65 | 1240 66 | 1240 68 | 1240 71 | 1240 72 | 1240 73 | 1240 74 | 1240 77 | |
|---|---------------|---------------|---------------|---------------|-------------------------|-------------------------|---------------|---------------|---------------|----------------|----------------|---------------|---------------|---------------|---------------|---------------|---------------|---------------|---------------|---------------|---------------|---------------|--------------------------|---------------|---------------|---------------|---------------|--------------------------------|---------------|---------------|--------------------------------|---------------|---------------|---------------------------|---------------|---------------|---------------|---------------|---------------|---------------|---------------|---------------|---------------|---------------|---------------|---------------|---------------|---------------|---------------|---------------|---------------|---------------|---------------|---------------|-------------------|
| REGISTRATION DISTRICT FA | 99 | 65 | GS | GS GS | GS | 65 | GS | GS | S | 3 8 | 3 | 3 3 | GS | 65 | 65 | 65 | 65 | 65 | 65 | 65 | 92 | 65 | 65 | GS | GS | GS | GS | GS | GS | GS | GS | GS | GS | GS | GS | 65 | 65 | GS | 65 | GS | 92 | GS | GS | 95 | 65 | GS | ,, |
| PROVINCE | KWAZULU-NATAL | KWAZULU-NATAL | KWAZULU-NATAL | KWAZULU-NATAL | KWAZULU-NATAL | KWAZULU-NATAL | KWAZULU-NATAL | KWAZULU-NATAL | KWAZUIU-NATAI | KW/AZIIIINATAI | MWAZOLO-IMATAL | KWAZULU-NAIAL | KWAZULU-NATAL | KWAZULU-NATAL | KWAZULU-NATAL | KWAZULU-NATAL | KWAZULU-NATAL | KWAZULU-NATAL | KWAZULU-NATAL | KWAZULU-NATAL | KWAZULU-NATAL | KWAZULU-NATAL | KWAZULU-NATAL | KWAZULU-NATAL | KWAZULU-NATAL | KWAZULU-NATAL | KWAZULU-NATAL | KWAZULU-NATAL | KWAZULU-NATAL | KWAZULU-NATAL | KWAZULU-NATAL | KWAZULU-NATAL | KWAZULU-NATAL | KWAZULU-NATAL | KWAZULU-NATAL | KWAZULU-NATAL | KWAZULU-NATAL | KWAZULU-NATAL | KWAZULU-NATAL | KWAZULU-NATAL | KWAZULU-NATAL | KWAZULU-NATAL | KWAZULU-NATAL | KWAZULU-NATAL | LATAIN IIII NATAI |



LGKZNG26-2018-OCT

REGION: ALL

| | Flovince of Rwazulu-Natai | | REGION: ALL |
|------|---|--------------------------------------|--|
| 1) | Application Number: APP0042174 | 2) | Gazette Number: LGKZNG26-2018-OCT |
| 3) | Applicant: BN RADEBE ID NO. 6410295476084 Association: HIGHFLATS TAXI ASSOCIATION | 4) | Applicant Address: G 20 JACOBS DURBAN KWA-ZULU 4052 |
| 5) | Existing Licence Holder: NOT APPLICABLE ID NO. NOT APPLICABLE | 6) | Existing Licence Holder Address: NOT APPLICABLE |
| 7) | Type of application: ADD AUTHORISATIONS/ROUTES | 8) | Operating Licence Number: LGKZN0503000751 |
| 9) | Vehicle Type: NOT AVAILABLE | 10) | 1 X 14 (SEATED) + 0 (STANDING) |
| 11) | Region: SISONKE | | |
| 12.1 | HIGHFLATS TO NZUKE FROM HIGHFLATS TAXI RANK TURN LEFT INTO R6 PROCEED ALONG THIS ROAD PICKING AND DROPI AT NZUKE AND RETURN ALONG THE SAME ROUTE | PIŃG F | PASSENGERS UNTIL YOU REACH THE CIRCLE |
| 12.2 | HIGHFLATS TO NKALOKAZI FROM HIGHFLATS TAXI RANK TURN LEFT INTO R6- ALONG THIS ROAD PICKING AND DROPPING PASS NKALOKAZI AND RETURN ALONG THE SAME ROUT | EŃGE | RS UNTIL YOU REACH THE CIRCLE AND AT |
| 12.3 | HIGHFLATS TO NUMBER 7 FROM HIGHFLATS TAXI RANK TURN LEFT INTO R6 D939 TO NO. 7 PROCCED ALONG THIS ROAD PICKI THE CIRCLE AND AT NUMBER 7 AND RETURN ALO | NĠ AN | ID DROPPING PASSENGERS UNTIL YOU RACH |
| 12.4 | HIGHFLATS TO NYANTA FROM HIGHFLATS TAXI RANK TURN LEFT INTO R6- PROCEED ALONG THIS ROAD PICKING AND DROPI AT NYANTA AND RETURN ALONG THE SAME ROUT | PIŃG F | PASSENGERS UNTIL YOU REACH THE CIRCLE |
| 12.5 | HIGHFLATS TO ESIGWEDLENI FROM HIGHFALTS TXI RANK TURN LEFT INTO R612 P73, TURN LEFT INTO D2096 TO ESIGWEDLENI PRO PASSENGERS UNTIL YOU REACH THE CIRCLE AT I ROUTE TO HIGHFLATS TAXI RANK. | OCEED | ALONG THIS ROAD PICKING AND DROPPING |
| 12.6 | HIGHFLATS TO KWAMASHESHISA LOCATION FROM HIGHFALTS TAXI RANK TURN LEFT INTO R6- PROCEED ON THIS ROAD UNTIL THE DEAD END NE RETURN ALONG THE SAME ROUTE TO HIGHFLATS | EAR K | WAMASHESHISA PRIMARY SCHOOL AND |
| 12.7 | HIGHFLATS TO KANOKWENA FROM HIGHFLATS TAXI RANK TURN LEFT INTO R6 AND DROPPING PASSENGERS ALONG THIS ROUTE CONTINUE PICKING AND DROPPING PASSENGERS STRAIGHT UNTIL YOU REACH THE CIRCLE AT THE ROAD TURN RIGHT AT THE JUNCTION, PROCEED OF PASSENGERS UNTIL YOU REACH THE CIRCLE AT INTO HIGHFLATS TAXI RANK. | E, TUR S AT TH TOP C ON THI | N RIGHT INTO D958 (UMGODI ROAD) AND HE 'Y' JUNCTION TURN RIGHT, PROCEED OF THE MOUNTAIN, GO BACK ON THE SAME IS ROAD PICKING AND DROPPING |
| 12.8 | HIGHFLATS TO MAGUGU LOCATION FROM HIGHFLATS TAXI RANK TURN LEFT INTO R6- AND DROPPING PASSENGERS ALONG THIS ROUTE DROPPING PASSENGERS UNTIL YOU REACH THE AND RETURN ALONG THE SAME ROUTE TO HIGHF | E, TUR CIRCL | N LEFT ON D1045 CONTINUE PICKING AND E AT MAGUGU (NEAR UMHLABASHANA RIVER) |
| 12.9 | HIGHFLATS TO NHLALWANE LOCATION FROM HIGHFLATS TAXI RANK TURN LEFT TO R612 AND DROPPING PASSENGERS ALONG THIS ROUTE ROAD PICKING AND DROPPING PASSENGERS UNT RETURN ALONG THE SAME ROUTE TO HIGHFLATS | E, TUR IL YO | N RIGHT ON D928, CONTINUE ALONG THIS J REACH THE CIRCLE AT NHLALWANE AND |



LGKZNG26-2018-OCT

REGION: ALL

12.10 HIGHFLATS TO INDIZA (GUMAMATANA) LOCATION

FROM HIGHFLATS TAXI RANK TURN LÉFT INTO R612 AND THEN TURN RIGHT INTO P68 PICKING AND DROPPING PASSENGERS ALONG THIS ROUTE, TURN RIGHT D1121 AND CONTINUE ALONG THIS ROAD PICKING AND DROPPING PASSENGERS, TURN RIGHT AT UNNAMED ROAD (EMANGAMAZINI), CONTINUE PICKING AND DROPPING PASSENGERS, CROSS THE INDIZA RIVER BRIDGE, CONTINUE UNTIL YOU REACH THE CIRCLE AT INDIZA LOCATION AND RETURN ALONG THE SAME ROUTE TO HIGHFLATS TAXI RANK.

12.11 HIGHFLATS TO KWADUNUSE LOCATION

FROM HIGHFLATS TAXI RANK TURN LEFT INTO R612 AND THEN RIGHT INTO P68, CONTINUE ON P68 PICKING AND DROPPING PASSENGERS ALONG THIS ROUTE, TURN LEFT INTO UNNAMED ROAD TO DUNUSE, CONTINUE ALONG THIS ROAD PICKING AND DROPPING PASSENGERS UNTIL YOU REACH THE CIRCLE AT KWADUNUSE AND RETURN ALONG THE SAME ROUTE TO HIGHFLATS TAXI RANK.

12.12 HIGHFLATS TO ETHALENI LOCATION

FROM HIGHFLATS TAXI RANK TURN LEFT INTO R612 AND THEN RIGHT INTO P68, CONTINUE ON P68 PICKING AND DROPPING PASSENGERS ALONG THIS ROUTE, TURN RIGHT INTO UNNAMED ROAD TO ETHALENI PREVIOUSLY CALLED MADONELA, CONTINUE ALONG THIS ROUTE PICKING AND DROPPING PASSENEGERS GO PASS MADONELA STORE UNTIL YOU REACH THE CIRCLE AT ETHALENI AND RETURN ALONG THE SAME ROUTE TO HIGHFLATS TAXI RANK.

12.13 HIGHFLATS TO MARIATROST MISSION

FROM HIGHFALTS TAXI RANK TURN LEFT INTO P612 AND THEN TURN RIGHT ON P68, CONTINUE ON P68 PICKING AND DROPPING PASSENGERS ALONG THIS ROUTE. TURN LEFT INTO D925 CONTINUE ALONG THIS ROUTE PICKING AND DROPPING PASSENGERS UNTIL YOU REACH THE CIRCLE AT MAIATROST (NEAR DUMUKA PRIMARY SCHOOL) AND RETURN ALONG THE SAME ROUTE TO HIGHFLATS TAXI RANK.

12.14 HIGHFLATS TO HADEBE TRIBAL AUTHORITY

FROM HIGHFLATS TAXI RANK TURN LEFT INTO R612 AND THEN TURN RIGHT ON P68, CONTINUE ON P68 PICKING AND DROPPING PASSENGERS ALONG THIS ROUTE, TURN RIGHT INTO L1019, CONTINUE ALONG THIS ROAD PICKING AND DROPPING PASSENGERS UNTIL YOU REACH THE CIRCLE AT HADEBE TRIBAL AUTHORITY AND RETURN ALONG THE SAME ROUTE TO HIGHFLATS TAXI RANK.

12.15 HIGHFLATS TO MQANGQALA

FROM HIGHFLATS TAXI RANK TURN LEFT INTO R612 AND THEN TURN RIGHT P68, CONTINUE ON P68 PICKING AND DROPPING PASSENGERS ALONG THIS ROUTE, TURN RIGHT ON D921 MQANGQALA AND CONTINUE ALONG THIS ROAD PICKING AND DROPPING PASSENGERS UNTIL YOUR REACH THE CIRCLE AT MQANGQALA (THE DIPPING TANK NEAR UMZIMKHULU RIVER) AND RETURN TO HIGHFLATS TAXI RANK.

12.16 HIGHFLATS TO SPRINGVALE

FROM HIGHFLATS TAXI RANK TURN LEFT IN D47 RIGHT INTO R612, TURN RIGHT INTO P113 PROCEED ON THIS ROD PICKING AND DROPPING PASSENGERS, TURN RIGHT ON P77 PICKING AND DROPPING PASSENGERS CONTINUE TO THE JUNCTION TURN RIGHT ON P729 PROCEED PICKING AND DROPPING PASSENGERS UNTIL YOU REACH THE JUNCTION OF D1005 AND P729 RETURN ALONG P729 AND THEN TURN RIGHT INTO P77 PROCEED ALONG THIS ROAD PICKING AND DROPPING PASSENGERS UNTIL ITS JUNCTION WITH D965 AND RETURN ALONG P77 AND TURN RIGHT ON D968 UNTIL IT ENDS ND RETURN ALONG D968 PICKING AND DROPPING PASSENGERS TURN RIGHT INTO D340 THEN TURN LEFT ON D967 PICKING AND DROPPING PASSENGERS UNTIL JUNCTION OF D967 AND D968. RETURN ON D967 PROCEED UNTIL LEFT TURN AT D340 TURN RIGHT INTO D1037 PROCEED UNTIL THE ROAD ENDS AND RETURN ALONG THE SAME ROAD D 1037 PICKING AND DROPPING PASSENGERS TURN RIGHT INTO D340 AND TURN RIGHT INTO P113 PICKAND DROP PASSENGERS ALONG P113 TURN RIGHT INTO L51 PICKING AND DROPPING ALONG THE ROUTE TO HIGHFLATS.

12.17 HIGHFLATS TO PORT SHEPSTONE

FROM HIGHFLATS TAXI RANK TURN LEFT INTO R612 THEN TURN RIGHT INTO P68 CONTINUE STRAIGHT TO PORT SHEPSTONE TURN RIGHT BATSTONES DRIFT, AFTER CROSSING THE UMZIMKHULU RIVER BRIDGE TURN LEFT INTO SUGAR MILL ROAD P464 NELSON MANDELA DRIVE CONTINUE STRAIGHT TURN RIGHT INTO RYDER STREET AND ENTER PORT SHEPSTONE TAXI RANK. RETURN TO HIGHFLATS TAXI RANK.



LGKZNG26-2018-OCT

REGION: ALL

12.18 HIGHFLATS TO ENDWEBU

FROM HIGHFLATS TAXI RANK TURN LEFT INTO R612 AND TURN RIGHT INTO P68 TURN LEFT INTO D158 PROCEED ALONG THIS ROAD TO ENDWEBU HOLDING AREA PICKING AND DROPPING PASSENGERS ALONG THE ROUTE AND RETURN TO HIGHFLATS TAXI RANK.

12.19 HIGHFLATS TO EMAZABEKWENI

FROM HIGHFLATS TAXI RANK TURN RIGHT INTO R612 PROCEED STRAIGHT ALONG THIS ROAD PICKING AND DROPPING PASSENGERS AND TURN LEFT INTO P112 AND DROPPING PASSENGERS. TURN RIGHT INTO L1773 PROCCED STRAIGHT PICKING AND DROPPING PASSENGERS UNTIL YOU TURN AT A CIRCLE AT EZINDONGENI AND RETURN ALONG THE SAME ROAD PICKING AND DROPPING PASSENGERS UNTIL YOU REACH P112 AND TURN RIGHT INTO L1317 PICKING AND DROPPING PASSENGERS UNTIL YOU TURN AT A CIRCLE AT KWANKOSI AND RETURN ALONG THE SAME ROAD TURN RIGHYT ON P112 PICKING AND DROPPING PASSENGERS TURN LEFT INTO D1044 PICKING AND DROPPING PASSENEGERS UNTIL YOU TURN AT A CIRCLE AT EMCHIZWENI PICKING AND DROPPING PASSENGERS UNTIL YOUR REACH D960 TO BOVINI PROCEED ALONG PICKING AND DROPPING PASSENGERS TURN RIGHT INTO L1884 AND TURN RIGHT PICKING AND DROPPING UNTIL YOUR REACH A CIRCLE AND TURN AT KWASHAYAMOYA AND RETURN ALONG THE SAME ROUTE PICKING AND DROPPING PASSENGERS TURN RIGHT INTO D960 AND TURN RIGHT PROCEED STRAIGHT PICKING AND DROPPING PASSENGERS UNTIL YOU TURN RIGHT INTO L2114 UNTIL YOU TURN AT A CIRCLE AT MDABU AND RETURN ON THE SAME ROUTE PICKING AND DROPPING PASSENGERS UNTIL RIGHT INTO D960 PROCEED STRAIGHT ALOG THIS ROAD TILL YOU REACH EMADUNGENI TRIBAL AUTHORITY PROCEED STRAIGHT PICKING AND DROPPING PASSENGERS CROSS A BRIDGE(EMGODI) PROCEED STRAIGHT PICKING AND DROPPING PASSENGERS AND TURN RIGHT INTO D957 PROCEED STRAIGHT PICKING AND DROPPING PASSENGERS UNTIL YOU TURN AT A CIRCLE AT EMAZABEKWENI (ETHAFENI/MBHAMBALALA) AND RETURN TO HIGHFLATS TAXI RANK

12.20 HIGHFLATS TO JOHANNESBURG

FROM HIGHFLATS TAXI RANK TURN RIGHT INTO R612 AT THE CROSS JUNCTION WITH R56 TOWARDS RICHMOND ROAD AND THEN PROCEED TOWARD PIETERMARITZBURG TURN RIGHT RITCHIE ROAD AND LEFT INTO MARKET ROAD WHICH WILL LEAD YOU INTO N3 TOWARDS JOHANNESBURG, DRIVE ON N3 THEN OFF RAMP ONTO M2 JOHANNESBURG TEN OFF RAMP ON RISSIK STREET AND TURN RIGHT INTO DEVILLIES STREET AND LEFT INTO WANDERERS STREET TO PARK CITY TAXI RANK AND RETURN ALONG THE SAME ROUTE TO HIGHFLATS.

12.21 HIGHFLATS TO DURBAN

FROM HIGHFLATS TAXI RANK TURN LEFT INTO D47 RIGHT INTO R612, RIGHT INTO P113, TURN RIGHT INTO R56, TURN RIGHT INTO UMLAAAS ROAD (R603) PROCEED UNTIL YOU JOIN N3 TO DURBAN, PROCEED ON THE N3, TURN LEFT INTO M13, TURN LEFT TO JOIN JOSIAH GUMEDE ROAD TO PINETOWN, DROP PASSENGERS ONLY ON JOSIAH GUMEDE ROAD (OPPOSITE KFC), CONTINUE ON JOSIAH GUMEDE TURN RIGHT TO CROMPTON ROAD, TURN LEFT INTO M13, JOIN THE N3 TO DURBAN, SLIDE LEFT INTO N OLD DUTCH ROAD, TURN RIGHT INTO MARKET ROAD, RIGHT INTO CHRIS NTULI ROAD (AROUND THE VICTORIA BUS TERMINUS), TURN RIGHT INTO WARWICK AVENUE/JULIUS NYERERE, LEFT INTO ETNA LANE TAXI RANK AND RETRUN ALONG THE DAME ROUTE TO HIGHFLATS.

12.22 HIGHFLATS TO ECHIBINI

FROM HIGHFLATS TAXI RANK TURN LEFT INTO R612, TURN RIGHT INTO P73, TURN LEFT INTO D1051 TO ECHIBINI PROCEED ALONG THIS ROAD PICKING AND DROPPING PASSENGERS UNTIL YOU REACH THE CIRCLE AT ECHIBINI AND RETURN ALONG THE SAME ROUTE TO HIGHFLATS TAXI RANK.

12.23 HIGHFLATS TO HLOKOZI

FROM HIGHFLATS TAXI RANK INTO R612, TURN INTO AND ALONG P73 TO HLOKOZI TAXI RANK AND RETURN ALONG THE SAME ROUTE.



LGKZNG26-2018-OCT

REGION: ALL

12.24 HIGHFLATS TO DURBAN

FROM HIGHFLATS TAXI RANK, TURN LEFT INTO R612 AND PROCEED TO PARK RYNIE, LEFT INTO N2 AND PROCEED TO DURBAN, ENTERING DURBAN ALONG THE (M4) SOUTHERN FREEWAY, TURN LEFT INTO MOORE ROAD AND PROCEED TO RANK 100A IN SYDNEY ROAD AND RETURN TO HIGHFLATS TAXI RANK AS FOLLOWS:

FROM SYDNEY ROAD TAXI RANK, RIGHT INTO CANBERRA ROAD OR MC DONALD ROAD, RIGHT INTO GALE STREET AND PROCEED AS PER ROUTE 1 IN THE OPPOSITE DIRECTION TO HIGHFLATS TAXI RANK.

INBOUND ROUTE

SAME AS ROUTE 1 UP TO M4 THEN: LEFT INTO SMITH STREET OR LEFT INTO MOORE ROAD, RIGHT INTO WARWICK AVENUE, LEFT INTO ETNA LANE AND PROCEED TO ETNA ROAD TAXI RANK, AND RETURN SUBSTANTIALLY ALONG THE SAME ROUTES TO HIGHFLATS.

12.25 HIGHFLATS TO IXOPO

FROM HIGHFLATS TAXI RANK INTO ALONG R612 TO IXOPO, LEFT INTO MAIN STREET TO THE IXOPO TAXI RANK IN MAIN STREET AND RETURN TO HIGHFLATS TAXI RANK ALONG THE SAME ROUTE.

12.26 HIGHFLATS TO ST FAITHS.

FROM HIGHFLATS TAXI RANK TO ST FAITHS TAXI RANK ALONG P68 AND RETURN.



LGKZNG26-2018-OCT

REGION: ALL

1) **Application Number: APP0045651**

3) **Applicant: HC MGADENI** ID NO. 4906175145089

Association: THUTHUKANI TAXI ASSOCIATION

(HARDING)

Existing Licence Holder: NOT APPLICABLE

ID NO. NOT APPLICABLE

2) Gazette Number: LGKZNG26-2018-OCT

4) Applicant Address: P.O. BOX 475 **HARDING** 4680

6) **Existing Licence Holder Address:**

NOT APPLICABLE

Type of application: ADD AUTHORISATIONS/ROUTES

9) Vehicle Type: MINIBUS

8) **Operating Licence Number:** LGKZN1003000282

10) 1 X 15 (SEATED) + 0 (STANDING)

Region: UGU-OGWINI 12.1 HARDING TO BIZANA.

> FROM APPROVED TAXI RANK HARDING PROCEED ALONG HAWKINS STREET INTO N2, PROCEED UNTIL YOU JOIN GUNDRIFT/BIZANA, AND TURN LEFT INTO R56 TO APPROVED TAXI RANK IN BIZANA IN THE EASTERN CAPE. OFFLOAD, LOAD AND RETURN ALONG THE FORWARD ROUTE FORWARD ROUTE IN REVERSE

12.2 FROM APPROVED TAXI RANK IN HARDING PROCEED ALONG HAWKINS STREET INTO N2, PROCEED TOWARDS KOKSTAD THEN TURN LEFT INTO N2 TOWARDS UMTATA, TURN LEFT INTO R61 (PHAKADE) PROCEED INTO APPROVED TAXI RANK IN FLAGSTAFF. OFFLOAD, LOAD AND RETURN ALONG THE FORWARD ROUTE IN REVERSE.

ALTERNATIVELY: TURN AT MAGUSHENI (R61) TOWARDS BIZANA. TURN LEFT AND JOIN HARDING ROAD AT THE NOMLACU TURN OFF PROCEED TO HARDING.

FROM APPROVED TAXI RANK IN HARDING PROCEED ALONG HAWKINS STREET INTO N2. PROCEED 12.3 AND PASS KOKSTAD AND TURN LEFT TOWARDS UMTATA AND TURN LEFT INTO R61 (PHAKADE) PROCEDD AND TURN RIGHT AT MAGUSHENI AND PROCEED TO FLAGSTAFF (DROP OFF), PROCEED ALONG R61 TO LUSIKISIKI TAXI RANK. OFFLOAD, LOAD AND RETURN ALONG THE FORWARD ROUTE IN REVERSE. ALTERNATIVELY TURN AT MAGUSHENI (R61) TOWARDS BIZANA, TURN LEFT AND JOIN HARDING ROAD AT THE NOMLACU TURN OFF AND PROCEED TO HARDING.

FROM APPROVED TAXI RANK IN HARDING PROCEED ALONG HAWKINS STREET INTO N2, JOIN R56, 12.4 PASS UMZIMKHULU, RICHMOND, THORNVILLE, AND JOIN ALEXANDRA ROAD INTO COMMERCIAL STREET IN PIETERMARITZBURG, JOIN N3 AND PASS HOWICK, MOOI RIVER, HARRISMITH, JOIN N5 AND PASS BETHLEHEM, SENEKAL, WINBURG, JOIN R73 TO VIRGINIA INTO WELKOM TAXI RANK. OFFLOAD, LOAD AND RETURN ALONG THE FORWARD ROUTE IN REVERSE.

12.5 harding to Johannesburg.

> 21. FROM APPROVED TAXI RANK HARDING PROCEED ALONG HAWKINS STREET INTO N2, JOIN R56, PASS UMZIMKHULU, RICHMOND, THORNVILLE, AND JOIN ALEXANDRA ROAD INTO COMMERCIAL STREET IN PIETERMARITZBURG, JOIN N3 AND PASS HOWICK, MOOI RIVER, HARRISMITH, WARDEN, VILLIERS, HEIDELBERG, BOKSBURG, SPRUIT, ALBERTON AND JOINING M2 TO RISSIK STREET AND TURN RIGHT INTO DE VILLIERS IN JOHANNESBURG PARK CITY TAXI RANK AND PROCEED INTO APPROVED TAXI RANK IN JOHANNESBURG. OFFLOAD, LOAD AND RETURN ALONG THE FORWARD ROUTE IN REVERSE

12.6 FROM AN APPROVED TAXI RANK IN HARDING EXIT AND TURN LEFT TO FIELD STREET, UPON REACHING THE INTERSECTION TURN LEFT INTO LIVINGSTONE STREET UNTIL YOU APPROACH LIVINGSTONE HAWKINS STREET INTERSECTION. TURN RIGHT INTO HAWKINS STREET LEADING TO N2. AT N2 TURN TO LEFT (WEST), PROCEED VIA KOKSTAD (OFF LOAD), CEDARVILLE (OFF - LOAD) PROCEED UNTIL YOU REACH MATATIELE TAXI RANK AND USE THE SAME ROUTE ON RETURN.



LGKZNG26-2018-OCT

REGION: ALL

12.7 RUSTENBURG (NW)

FROM APPROVED TAXI RANK IN HARDING EXIT AND TURN LEFT TO FIELD STREET, UPON REACHING THE INTERSECTION TURN LEFT INTO LIVINGSTONE STREET UNTIL YOU APPROACH LIVINGSTONE / HAWKINS STREET INTERSECTION, TURN RIGHT INTO HAWKINS STREET LEADING N2 AT N2 JOIN R56, PASS UMZIMKULU, IXOPO, RICHMOND, PIETERMARITZBURG (DROP AND PASS), JOIN N3 TO JOHANNESBURG PROCEED UNTIL YOU JOIN N1 NORTH GOING PASS BOKSBURG, JOIN N1 TO PRETORIA TURN INTO R562, PROCEED UNTIL JOINING R511 PROCEED TO N4 TO RUSTENBURG TAXI RANK AND USE THE SAME ROUTE ON RETURN.

12.8 CARLETONVILLE (NW)

FROM APPROVED TAXI RANK IN HARDING EXIT AND TURN LEFT TO FIELD STREET, UPON REACHING THE INTERSECTION TURN LEFT INTO LIVINGSTONE STREET UNTIL YOU APPROACH LIVINGSTONE /HAWKINS STREET INTERSECTION, TURN RIGHT INTO HAWKINS STREET LEADING TO N2 AT N2 JOIN R56, PASS UMZIMKULU, IXOPO, MOOI RIVER, HARRISMITH, WARDEN VILLERS, VEREENINING (DROP & PASS), JOIN M2 TO CARLETON TAXI RANK AND ON RETURN USE THE SAME ROUTE.

12.9 ORKNEY (NW)

FROM APPROVED TAXI RANK IN HARDING EXIT AND TURN LEFT TO FIELD STREET, UPON REACHING THE INTERSECTION TURN LEFT INTO LIVINGSTONE STREET UNTIL YOU APPROACH LIVINGSTONE / HAWKINS STREET INTERSECTION, TURN RIGHT INTO HAWKINS STREET LEADING TO N2, AT N2 JOIN R56 PASS UMZIMKULU, IXOPO, RICHMOND, PIETERMARITZBURG (DROP AND PASS), JOIN THE N3 PASS HOWICK, MOOI RIVER, HARRISMITH, TURN TOWARDS BETLEHEM, PASS BETLEHEM, LANDRY& KROONSTAD AND STRAIGHT TO THE TAXI RANK IN ORKNEY AND USE THE SAME ROUTE ON RETURN.

12.10 HARDING TO UMZIMKHULU.

FROM APPROVED TAXI RANK IN HARDING PROCEED ALONG HAWKINS STREET INTO N2, JOIN R56 TO APPROVED TAXI RANK UMZIMKHULU. OFFLOAD, LOAD AND RETURN ALONG THE FORWARD ROUTE IN REVERSE.



LGKZNG26-2018-OCT

REGION: ALL

1) **Application Number: APP0045652**

Applicant: HC MGADENI 3) ID NO. 4906175145089

Association: THUTHUKANI TAXI ASSOCIATION

(HARDING)

Existing Licence Holder: NOT APPLICABLE

ID NO. NOT APPLICABLE

2) Gazette Number: LGKZNG26-2018-OCT

4) Applicant Address: P.O. BOX 475 **HARDING** 4680

6) **Existing Licence Holder Address:**

NOT APPLICABLE

Type of application: ADD AUTHORISATIONS/ROUTES

Vehicle Type: MINIBUS

9) 11) Region: UGU-OGWINI 8) **Operating Licence Number:**

LGKZN1003000105

10) 1 X 15 (SEATED) + 0 (STANDING)

12.1 HARDING TO BIZANA.

> FROM APPROVED TAXI RANK HARDING PROCEED ALONG HAWKINS STREET INTO N2, PROCEED UNTIL YOU JOIN GUNDRIFT/BIZANA, AND TURN LEFT INTO R56 TO APPROVED TAXI RANK IN BIZANA IN THE EASTERN CAPE. OFFLOAD, LOAD AND RETURN ALONG THE FORWARD ROUTE FORWARD ROUTE IN REVERSE

12.2 FROM APPROVED TAXI RANK IN HARDING PROCEED ALONG HAWKINS STREET INTO N2, PROCEED TOWARDS KOKSTAD THEN TURN LEFT INTO N2 TOWARDS UMTATA, TURN LEFT INTO R61 (PHAKADE) PROCEED INTO APPROVED TAXI RANK IN FLAGSTAFF. OFFLOAD, LOAD AND RETURN ALONG THE FORWARD ROUTE IN REVERSE.

ALTERNATIVELY: TURN AT MAGUSHENI (R61) TOWARDS BIZANA. TURN LEFT AND JOIN HARDING ROAD AT THE NOMLACU TURN OFF PROCEED TO HARDING.

12.3 FROM APPROVED TAXI RANK IN HARDING PROCEED ALONG HAWKINS STREET INTO N2. PROCEED AND PASS KOKSTAD AND TURN LEFT TOWARDS UMTATA AND TURN LEFT INTO R61 (PHAKADE) PROCEDD AND TURN RIGHT AT MAGUSHENI AND PROCEED TO FLAGSTAFF (DROP OFF), PROCEED ALONG R61 TO LUSIKISIKI TAXI RANK. OFFLOAD, LOAD AND RETURN ALONG THE FORWARD ROUTE IN REVERSE. ALTERNATIVELY TURN AT MAGUSHENI (R61) TOWARDS BIZANA, TURN LEFT AND JOIN HARDING ROAD AT THE NOMLACU TURN OFF AND PROCEED TO HARDING.

HARDING TO JOHANNESBURG 12.4

> 21. FROM APPROVED TAXI RANK HARDING PROCEED ALONG HAWKINS STREET INTO N2, JOIN R56, PASS UMZIMKHULU, RICHMOND, THORNVILLE, AND JOIN ALEXANDRA ROAD INTO COMMERCIAL STREET IN PIETERMARITZBURG, JOIN N3 AND PASS HOWICK, MOOI RIVER, HARRISMITH, WARDEN, VILLIERS, HEIDELBERG, BOKSBURG, SPRUIT, ALBERTON AND JOINING M2 TO RISSIK STREET AND TURN RIGHT INTO DE VILLIERS IN JOHANNESBURG PARK CITY TAXI RANK AND PROCEED INTO APPROVED TAXI RANK IN JOHANNESBURG. OFFLOAD, LOAD AND RETURN ALONG THE FORWARD ROUTE IN REVERSE.

FROM APPROVED TAXI RANK IN HARDING PROCEED ALONG HAWKINS STREET INTO N2, JOIN R56, 12.5 PASS UMZIMKHULU, RICHMOND, THORNVILLE, AND JOIN ALEXANDRA ROAD INTO COMMERCIAL STREET IN PIETERMARITZBURG, JOIN N3 AND PASS HOWICK, MOOI RIVER, HARRISMITH, JOIN N5 AND PASS BETHLEHEM, SENEKAL, WINBURG, JOIN R73 TO VIRGINIA INTO WELKOM TAXI RANK. OFFLOAD, LOAD AND RETURN ALONG THE FORWARD ROUTE IN REVERSE

12.6 FROM AN APPROVED TAXI RANK IN HARDING EXIT AND TURN LEFT TO FIELD STREET, UPON REACHING THE INTERSECTION TURN LEFT INTO LIVINGSTONE STREET UNTIL YOU APPROACH LIVINGSTONE HAWKINS STREET INTERSECTION, TURN RIGHT INTO HAWKINS STREET LEADING TO N2. AT N2 TURN TO LEFT (WEST), PROCEED VIA KOKSTAD (OFF LOAD), CEDARVILLE (OFF - LOAD) PROCEED UNTIL YOU REACH MATATIELE TAXI RANK AND USE THE SAME ROUTE ON RETURN.

12.7 CARLETONVILLE (NW)

> FROM APPROVED TAXI RANK IN HARDING EXIT AND TURN LEFT TO FIELD STREET, UPON REACHING THE INTERSECTION TURN LEFT INTO LIVINGSTONE STREET UNTIL YOU APPROACH LIVINGSTONE /HAWKINS STREET INTERSECTION, TURN RIGHT INTO HAWKINS STREET LEADING TO N2 AT N2 JOIN R56, PASS UMZIMKULU, IXOPO, MOOI RIVER, HARRISMITH, WARDEN VILLERS, VEREENINING (DROP & PASS), JOIN M2 TO CARTONVILLE TAXI RANK (DROP & PASS) JOIN M2 TO CARLETON TAXI RANK AND ON RETURN USE THE SAME ROUTE.



LGKZNG26-2018-OCT

REGION: ALL

| 12.8 | l orkney (NW | 1) |
|------|--------------|----|

FROM APPROVED TAXI RANK IN HARDING EXIT AND TURN LEFT TO FIELD STREET, UPON REACHING THE INTERSECTION TURN LEFT INTO LIVINGSTONE STREET UNTIL YOU APPROACH LIVINGSTONE / HAWKINS STREET INTERSECTION, TURN RIGHT INTO HAWKINS STREET LEADING TO N2, AT N2 JOIN R56 PASS UMZIMKULU, IXOPO, RICHMOND, PIETERMARITZBURG (DROP AND PASS), JOIN THE N3 PASS HOWICK, MOOI RIVER, HARRISMITH, TURN TOWARDS BETLEHEM, PASS BETLEHEM, LANDRY& KROONSTAD AND STRAIGHT TO THE TAXI RANK IN ORKNEY AND USE THE SAME ROUTE ON RETURN.

12.9 RUSTENBURG (NW)

FROM APPROVED TAXI RANK IN HARDING EXIT AND TURN LEFT TO FIELD STREET, UPON REACHING THE INTERSECTION TURN LEFT INTO LIVINGSTONE STREET UNTIL YOU APPROACH LIVINGSTONE / HAWKINS STREET INTERSECTION, TURN RIGHT INTO HAWKINS STREET LEADING N2 AT N2 JOIN R56, PASS UMZIMKULU, IXOPO, RICHMOND, PIETERMARITZBURG (DROP AND PASS), JOIN N3 TO JOHANNESBURG PROCEED UNTIL YOU JOIN N1 NORTH GOING PASS BOKSBURG, JOIN N1 TO PRETORIA TURN INTO R562, PROCEED UNTIL JOINING R511 PROCEED TO N4 TO RUSTENBURG TAXI RANK AND USE THE SAME ROUTE ON RETURN.

12.10 HARDING TO UMZIMKHULU.

FROM APPROVED TAXI RANK IN HARDING PROCEED ALONG HAWKINS STREET INTO N2, JOIN R56 TO APPROVED TAXI RANK UMZIMKHULU. OFFLOAD, LOAD AND RETURN ALONG THE FORWARD ROUTE IN REVERSE.



LGKZNG26-2018-OCT

REGION: ALL

1) **Application Number: APP0046038**

3) Applicant: V GOVENDER ID NO. 4811185088081

Association: UMZINTO TAXI OWNERS ASSOCIATION

2) Gazette Number: LGKZNG26-2018-OCT

4) Applicant Address: **PO BOX 259 UMZINTO**

KWA ZULU-NATAL

5) Existing Licence Holder: NOT APPLICABLE

ID NO. NOT APPLICABLE

Existing Licence Holder Address: 6)

NOT APPLICABLE

7) Type of application: ADD AUTHORISATIONS/ROUTES

Operating Licence Number: 8)

LGKZN1003000230

Vehicle Type: MINIBUS 10) 1 X 15 (SEATED) + 0 (STANDING)

11) Region: UGU-OGWINI

FROM UMZINTO TAXI RANK, TURN RIGHT INTO UMZINTO OLD MAIN ROAD (P197/1), TURN LEFT INTO 12.1 UNNAMED ROAD TO RIVERSIDE PARK. DROP OF AND PICK UP AT THE PARKING AREA ALONG THE UNNAMED ROAD AT RIVERSIDE PARK. TURN RIGHT BACK INTO UNNAMED ROAD AND TURN LEFT INTO OLD MAIN ROAD P197/1, DROP OFF AND PICK UP AT TEMPLE ROAD TURN OFF ALONG THE SAME OLD MAIN ROAD, DROP OFF AND PICK UP AT HAZELWOOD STORE PROCEED ALONG OLD MAIN ROAD,

TURN RIGHT INTO FLAMINGO ROAD LEADING TO GHANDINAGER TOWNSHIP, DROP OFF AND PICK UP AT THE INTERSECTION OF NIGHTINGALE ROAD, DROP OFF AND PICK UP AT INTERSECTION OF NIGHTINGALE AND PELICAN ROAD. TURN RIGHT INTO FALCON ROAD DROP OFF AND PICK UP AT INTERSECTION OF FALCON ROAD, DROP OFF AND PICK UP AT THE INTERSECTION OF NIGHTINGALE AND FALCON ROAD, TURN LEFT INTO NIGHTINGALE ROAD, TURN RIGHT INTO FLAMINGO ROAD, DROP OFF AND PICK AT THE INTERSECTION OF FLAMINGO AND P197/1 (UMZINTO OLD MAIN ROAD), TURN LEFT INTO P197/1 DROP OFF AND PICK UP AT HAZELWOOD STORE, DROP OFF AND PICK TEMPLE ROAD PROCEED ALONG OLD MAIN ROAD P197/1 DROP OFF AND PICK UP AT TURN OFF TO RIVERSIDE PARK PROCEED ALONG THE SAME ROAD AND TURN LEFT INTO UMZINTO TAXI RANK AND DROP

PASSENGERS.

12.2 UMZINTO TO BHIZANA AND RETURN:

DEPART FROM UMZINTO TAXI RANK, TURN LEFT AT UMZINTO OLD MAIN ROAD, TURN LEFT ESPERANZA SEZELA ROAD AND TURN RIGHT INTO FREEWAY SOUTHBOUND UNTIL THE END OF THE FREEWAY PROCEED ALONG R61 DIRECT TO BHIZANA TAXI RANK.

DEPART FROM BHIZANA TAXI RANK AND TURN RIGHT INTO R61 FREEWAY PROCEED STRAIGHT UNTIL BEGINNING OF THE N2 FREEWAY NORTH BOUND AT SOUTHBROOM PROCEED ALONG THE N2 FREEWAY, TURN LEFT AT THE SEZELA INTERSECTION, TURN LEFT AGAIN INTO ESPERANZA SEZELA ROAD, OFF LOAD AT BURTON AND OFF LOAD AT NYUSWA, OFF LAOD AT KWA SHABALALA, OFF LOAD AT GILBHEN, OFF LOAD AT NDLOVIN AND OFF LOAD AT MAHLUBI STORE, OFF LOAD AT BHINIVA, OFF LOAD AT EPÚLANGWEN, OFF LOAD AT CHIBINI, OFF LOAD AT ESPERANZÁ, OFF LOAD AT ENGINÉ MOTOR GARAGE, OFF LOAD AT FNB BANK, OFF LOAD AT KISMET STORE AND OFF LOAD AT CHECKOUT STORE, PASS ROBOT TURN RIGHT AT UMZINTO TAXI RANK AND RETURN.



LGKZNG26-2018-OCT

REGION: ALL

12.3 UMZINTO TO DUMISA.

FORWARD JOURNEY.

FROM UMZINTO TAXI RANK, TURN RIGHT INTO UMZINTO OLD MAIN, TURN LEFT INTO RIVERSIDE PARK, DROP OFF AND PICK UP PASSENGERS AT THE PARKING AREA, PROCEED TO THE UMZINTO OLD MAIN ROAD AND TURN LEFT, ALONG THE MAIN ROAD, DROP OFF AND PICK UP PASSENGERS AT TEMPLE ROAD, DROP OFF AND PICK UP PASSENGERS AT HAZELWOOD STORE, PROCEED ALONG THE OLD MAIN ROAD, TURN LEFT INTO D153 ROAD, PROCEED ALONG THE D153 ROAD, THEN DROP OFF AND PICK UP AT KARIMS, PROCEED ALONG D153 ROAD, DROP OFF AND PICK UP AT OQALWENI, PROCEED ALONG THE D153 ROAD THEN DROP OFF AND PICK UP PASSENGERS AT GODENI, DROP OFF AND PICK UP PASSENGERS AT KWA MAKHANYA, PROCEED ALONG THE SAME D153, DROP OFF AND PICK UP PASSENGERS AT KWA MAKHANYA, PROCEED ALONG THE SAME D153, DROP OFF AND PICK UP AT KWA NGCOBO, PROCEED ON THE SAME ROAD, DROP OFF AND PICK UP AT KWANTOBELA STORE, DROP OFF AND PICK UP PASSENGERS AT KWAMVUBU ESIQIWINI, PROCEED ALONG THE SAME ROAD, DROP AND PICK UP PASSENGERS AT KWADUMISA ERINGINI.

FORWARD JOURNEY.

PICK UP AND DROP OFF PASSENGERS AT KWADUMISA ERINGINI, PROCEED ALONG D153 ROAD, PICK UP AND DROP AT KWAMBULU ESIQIWINI, PROCEED ALONG THE SAME ROAD, PICK UP AND DROP OFF PASSENGERS AT KWANTOBELA STORE PROCEED, PICK UP AND DROP OFF PASSENGERS AT KWANGCOBO STORE, PROCEED ALONG THE SAME ROAD, PICK UP AND DROP OFF PASSENGERS AT EDIPHWINI RANK, PROCEED ALONG THE SAME ROAD, PICK UP AND DROP OFF PASSENGERS AT KWAMAKHANYA, PROCEED PICK UP AND DROP OFF PASSENGERS AT KWAMALUNGISA, PROCEED PICK UP AND DROP OFF AT OQALWENI, PROCEED AND PICK PASSENGERS AT KARIMS, PROCEED ALONG THE SAME ROAD (D153), TURN RIGHT INTO UMZINTO OLD MAIN ROAD, PICK UP AND DROP OFF PASSENGERS AT HAZELWOOD STORE, PROCEED ALONG THE SAME ROAD, PICK UP AND DROP OFF PASSENGERS AT TEMPLE ROAD, PROCEED ALONG THE OLD MAIN ROAD, TURN RIGHT INTO RIVERSIDE PARK PARKING AREA, DROP OFF AND PICK UP PASSENGERS AND RETURN INTO UMZINTO OLD MAIN ROAD, TURN LEFT INTO UMZINTO TAXI RANK.

12.4 9. UMZINTO TO PORT SHEPSTONE

FROM UMZINTO TAXI RANK, TURN LEFT INTO OLD MAIN ROAD, TURN LEFT INTO ESPERANZA TO SEZELA ROAD, TURN RIGHT TO (N2) SOUTH BOUNDARY, TURN LEFT INTO R102, DROP OFF ONLY AT HIBBERDENE ALONG R102, DROP OFF ONLY, AT THE INTERSECTION OF R102 PAIRVIEW MISSION UMZUMBE ROAD, DROP OFF ONLY AT THE INTERSECTION OF R102 AND UMZUMBE STATION ROAD, DROP OFF MELVILLE ROAD INTERSECTION AND R102, DROP OFF ONLY AT SOUTH PORT, TURN OFF ALONG R102, DROP OFF ONLY AT THE SEA PARK ALONG R102, TURN RIGHT INTO AKIEN STREET, TURN LEFT INTO NELSON MANDELA DRIVE, TURN RIGHT INTO RYDER ROAD, PROCEED INTO THE RANK, OFFLOAD AND PICK UP.

RETURN JOURNEY.

FROM PORT SHEPSTONE TAXI RANK, INTO RYDER ROAD, TURN LEFT INTO SHEPSTONE STREET, TURN RIGHT INTO REYNOLD STREET, TURN RIGHT INTO COLLEY STREET, TURN LEFT INTO BAZLEY STREET, LEFT AGAIN INTO R102, TURN RIGHT AGAIN IN N2 FREEWAY NORTH BOUNDARY, TURN LEFT INTO ESPERANZA SEZELA RAOD, DROP OF AT BURTON INTERSECTION OF ESPERANZA SEZELA AND R102, DROP OFF AT KWA NYUSWA AT SHABALALA, DROP OFF AT GLIBHENI DROP OFF AT KWAJIJI JUNCTION, TURN RIGHT INTO UMZINTO OLD MAIN ROAD, TURN RIGHT INTO UMZINTO TAXI RANK AND OFF LOAD PASSENGERS.



LGKZNG26-2018-OCT

REGION: ALL

DEPART FROM UMZINTO TAXI RANK, TURN LEFT INTO UMZINTO OLD MAIN ROAD, TURN LEFT INTO PARK RYNIE – UMZINTO ROAD, TURN LEFT INTO R6129 (PARK RYNIE IXOPO ROAD), TURN LEFT INTO R104, THEN INTO N2 FREEWAY NORTH BOUND, TURN LEFT INTO JOYNER ROAD, TURN RIGHT INTO JEFFELS ROAD, DROP OFF POINT AT THE INTERSECTION OF PROSPECTION ROAD, TURN RIGHT INTO OLD SOUTH COAST ROAD, TURN LEFT INTO PRINCE MCWAYIZENI DRIVE, DROP OFF POINT EZIMBUZINI TAXI RANK, PROCEED ALONG PRINCE MCWAYIZENI DRIVE, TURN RIGHT INTO MANGOSUTHU HIGHWAY, DROP OFF POINT AT THE UMLAZI TEHUIS HOTEL ENTRANCE, PROCEED ALONG SOUTH COAST ROAD, DROP OFF POINT AT S.J.SMITH HOSTEL ENTRANCE, PROCEED ALONG THE SOUTH COAST, DROP OFF POINT AT MEREBANK RAILWAY STATION, PROCEED ALONG SOUTH COAST ROAD, THEN TURN LEFT INTO EDWIN SWALES VC DRIVE, PROCEED TO UMBILO ROAD DROP OFF POINT AT KING EDWARD ENTRANCE, PROCEED ALONG UMBILO ROAD THEN TURN RIGHT INTO GALE STREET, TURN LEFT INTO WARWICK AVENUE, TURN RIGHT INTO THE RANK NO 2900-293 AND OFFI OAD PASSENGERS.

(RETURN JOURNEY)

DEPART FROM THE TAXI RANK 290-293 WARWICK AVENUE, DURBAN, TURN LEFT INTO WEST STREET, TURN RIGHT INTO PARK STREET AT THE INTERSECTION WITH SMITH STREET, TURN RIGHT INTO SOUTHERN FREEWAY (M4), LEFT INTO THE N2 SOUTH BOUND, PROCEED STRAIGHT, TURN LEFT INTO THE R100, TURN RIGHT INTO R120, DROP OFF POINT AT THE GJ CROOKES HOSPITAL ENTRANCE, PRO 1. UMZINTO TO DURBAN

(FORWARD JOURNEY)

DEPART FROM UMZINTO TAXI RANK, TURN LEFT INTO UMZINTO OLD MAIN ROAD, TURN LEFT INTO PARK RYNIE – UMZINTO ROAD, TURN LEFT INTO R6129 (PARK RYNIE IXOPO ROAD), TURN LEFT INTO R104, THEN INTO N2 FREEWAY NORTH BOUND, TURN LEFT INTO JOYNER ROAD, TURN RIGHT INTO JEFFELS ROAD, DROP OFF POINT AT THE INTERSECTION OF PROSPECTION ROAD, TURN RIGHT INTO OLD SOUTH COAST ROAD, TURN LEFT INTO PRINCE MCWAYIZENI DRICE, DROP OFF POINT EZIMBUZINI TAXI RANK, PROCEED ALONG PRINCE MCWAYIZENI DRIVE, TURN RIGHT INTO MANGOSUTHU HIGHWAY, DROP OFF POINT AT THE UMLAZI TEHUIS HOTEL ENTRANCE, PROCEED ALONG SOUTH COAST ROAD, DROP OFF POINT AT S.J.SMITH HOSTEL ENTRANCE, PROCEED ALONG THE SOUTH COAST, DROP OFF POINT AT MEREBANK RAILWAY STATION, PROCEED ALONG SOUTH COAST ROAD, THEN TURN LEFT INTO EDWIN SWALES VC DRIVE, PROCEED TO UMBILO ROAD DROP OFF POINT AT KING EDWARD ENTRANCE, PROCEED ALONG UMBILO ROAD THEN TURN RIGHT INTO GALE STREET, TURN LEFT INTO WARWICK AVENUE, TURN RIGHT INTO THE RANK NO 2900-293 AND OFF LOAD PASSENGERS

DEPART FROM UMZINTO TAXI RANK, TURN LEFT UMZINTO OLD MAIN ROAD, TURN LEFT INTO ESPERANZA SEZELA ROAD PROCEED, TURN LEFT INTO D13 ROAD, PROCEED, TURN LEFT INTO R102, DROP OFF AND PICK UP AT SELBOURNE HOTEL GOLF CLUB, DROP AND PICK UP AT UMDONI PARK ENTRANCE, PROCEED AT TEA GARDEN, DROP OFF AND PICK UP AT AIRES NURSERY TURN OFF, PROCEED ALONG R102, DROP OFF AND PICK UP AT KELSO CLINIC SHELTER, PROCEED AND TURN RIGHT INTO KELSO STATION ROAD, DROP OFF AND PICK UP AT THE STATION, PROCEED ALONG THE SAME ROAD AT HAPPY WANDERERS CARAVAN PARK CIRCLE, DROP OFF AND PICK UP PASSENGERS, TURN BACK ALONG STATION ROAD, TURN RIGHT INTO R102, DROP OFF AND PICK UP AT ABRAMS FARM, TURN OFF, PROCEED ALONG R102, DROP OFF AND PICK UP AT ELLINGHAM ESTATE HOLIDAY RESORT, PROCEED, DROP OFF AND PICK UP AT HALFWAY SERVICE STATION, PROCEED RIGHT INTO R612, PROCEED STRAIGHT TO PARK RYNIE STATION, DROP OFF AND PICK UP PASSENGERS

RETURN JOURNEY)

DEPART FROM PARK RYNIE STATION, TURN LEFT INTO R612, DROP OFF AND PICK UP PASSENGERS, AT PARK RYNIE SERVICE STATION, TURN LEFT INTO R102, DROP OFF AND PICK UP PASSENGERS AT ABRAMS FARMS, PROCEED ALONG R102, DROP OFF AND PICK UP PASSENGERS AT KELSO STATION ROAD, TURN OFF PROCEED ALONG R102, DROP OFF AND PICK UP PASSENGERS AT THE CLINIC SHELTER, DROP OFF AND PICK UP PASSENGERS AT PENNINGTON TEA GARDENS, TURN OFF, PROCEED, TURN RIGHT INTO D13 ROAD, DROP OFF AND PICK UP PASSENGERS AT NKOMBO POINT, PROCEED ALONG D13 ROAD, AT INTERSECTION, TURN RIGHT INTO SEZELA ESPERANZA ROAD, TURN RIGHT AGAIN INTO OLD MAIN ROAD UMZINTO AND TURN RIGHT INTO UMZINTO TAXI RANK



LGKZNG26-2018-OCT

REGION: ALL

12.7 UMZINTO TO SHAYAMOYA (FORWARD JOURNEY)

DEPART FROM THE UMZINTO TAXI RANK, TURN LEFT AT THE UMZINTO MAIN ROAD, TURN LEFT INTO TOWN BOARD, PROCEED TO SHAYAMOYA ALONG UMZINTO ROAD, OFF LOAD AT THE TOWNSHIP AND RETURN.

(RETURN JOURNEY)

DEPART FROM SHAYAMOYA TOWNSHIP, PICK UP AT PASSENGERS, TURN LEFT TO TOWN BOARD, OFF LOAD PASSENGERS, TURN RIGHT AND OFF LOAD AT KWIK FIT, OFF LOAD AT KISMET, OFF LOAD AT ADAMS STORE, PROCEED TO UMZINTO AND OFF LOAD AT UMZINTO TAXI RANK AND OFF LOAD PASSENGERS.

12.8 FROM UMZINTO TAXI RANK TURN LEFT INTO OLD MAIN ROAD UMZINTO. FROM INTERSECTION TURN LEFT ESPERANZA SEZELA ROAD TURN RIGHT TO R102. DROP OFF OR PICK UP BURTON INTERSECTION, DROP OFF / PICK UP / DROP OFF ON PICK UP KWA MAGWAZA JIJI INTERSECTION AND R102 PROCEED ALONG R102 DROP OFF OR PICK UP KWA MAHLOKOHLOKO COMPOUND, PICK UP OR DROP OFF AT INTERSECTION OF R102 AND P560 ROAD (BAZLEY ROAD) DROP OFF OR PICK UP AT INTERSECTIONP560 AND LAGOON DRIVE. TURN RIGHT INTO LAGOON DRIVE DROP OFF OR PICK UP AT INTERSECTION OF WATERWOOD HOLIDAY COTTAGES ENTRANCE DROP OFF BAZLEY BEACH CARAVAN CAMPING RESORT.

RFTURN

RETURN ALONG LAGOON DRIVE DROP OFF AND PICK UP WATERWOOD COTTAGES, DROP OFF OR PICK UP P560 LAGOON DRIVE TURN LEFT INTO P560 DROP OFF OR PICK UP AT THE INTERSECTION OF P560 AND R102 (KINGSDALE) TURN LEFT INTO R102 DROP OFF OR PICK UP AT THE BANANA FARM ENTRANCE. RETURN ALONG R102 DROP OFF AND PICK UP AT KWA MAHLOKOHLOKO COMPOUND PROCEED ALONG R102, DROP OFF OR PICK UP KWA BURTON INTERSECTION TURN LEFT TO ESPERANZA SEZELA ROAD DROP OFF AND PICK UP KWA NYUSWA, DROP OFF AND PICK UP AT NDLOVINI, DROP OFF PICK UP KWA JIJI JUNCTION, DROP OFF AND PICK UP KWAHLANTI, DROP OFF AND PICK UP AT BENEVA INTERSECTION, DROP OFF AND PICK UP ECHIBINI, DROP OFF AND PICK UP AT ESPERANZA DRIFT STORE TURN OFF DROP OFF AND PICK UP UMZINTO RAILWAY STATION, DROP OFF AT UMZINTO MOTOR GARAGE AND PICK UP TURN RIGHT TO UMZINTO OLD MAIN ROAD AT FNB DROP OFF AND PICK UP PROCEED ALONG MAIN ROAD PICK UP AND DROP OFF UMZINTO TOWN BOARD PROCEED ALONG MAIN ROAD, DROP OFF AT QUICK FITT OR PICK UP DROP OFF OR PICK UP AT CURRY BARN, DROP OFF OR PICK UP AT CHECKOUT PROCEED ALONG MAIN ROAD TURN RIGHT INTO THE TAXI RANK

(PICK UP ARE SUBJECT TO CONDITION 3 BELOW)

12.9 UMZINTO TO LUSIKISIKI.

FORWARD JOURNEY.

DEPART FROM UMZINTO TAXI RANK AND TURN LEFT AT UMZINTO OLD MAIN ROAD, TURN LEFT INTO ESPERANZA SEZELA ROAD, TURN RIGHT INTO N2 FREEWAY SOUTH BOUND UNTIL THE END OF THE FREEWAY AND PROCEED ALONG R61 DIRECT TO LUSIKISIKI MUNICIPALITY TAXI RANK.

RETURN JOURNEY.

DEPART FROM LUSIKISKI TAXI RANK, TURN RIGHT INTO R61 FREEWAY, PROCEED STRAIGHT UNTIL THE BEGINNING OF N2 FREEWAY NORTH BOUND AT SOUTH BROOM, PROCEED ALONG THE N2 FREEWAY, TURN LEFT AT SEZELA INTER CHANGE, TURN LEFT AGAIN INTO ESPERANZA SEZELA ROAD, OFF LOAD PASSENGERS AT EPULANGWENI, OFF LOAD PASSENGERS AT CHIBINI AND OFF LOAD PASSENGERS AT ESPERANZA, OFF LOAD AT ENGINE GARAGE, OFF LOAD KISMET STORE AND OFF LOAD AT CHECKOUT STORE UMZINTO, PASS ROBOTS, TURN RIGHT, OFF LOAD PASSENGERS AT UMZINTO TAXI RANK.



LGKZNG26-2018-OCT

REGION: ALL

12.10 UMZINTO TO PORT ST. JOHNS (FORWARD JOURNEY)

DEPART FROM UMZINTO TAXI RANK, TURN LEFT UMZINTO OLD MAIN ROAD, TURN LEFT INTO ESPERANZA SEZELA ROAD, TURN RIGHT INTO N2 FREEWAY SOUTH BOUND, UNTIL END OF FREEWAY, PROCEED ALONG R61. DIRECT TO PORT ST. JOHNS MUNICIPALITY TAXI RANK.

(RETURN JOURNEY)

DEPART FROM PORT ST. JOHNS TAXI RANK, TURN RIGHT INTO R61, PROCEED STRAIGHT UNTIL THE BEGINNING OF N2 FREEWAY NORTH BOUND, AT SOUTH BROOM, PROCEED ALONG THE N2 FREEWAY, TURN LEFT AT THE SEZELA INTERCHANGE, TURN LEFT AGAIN INTO ESPERANZA SEZELA ROAD, OFF LOAD AT BURTON POINT AND OFF LOAD PASSENGERS AT NYUSWA TURN OFF, OFF LOAD AT SHABALALA POINT, OFF LOAD AT GILIBHENI, OFF LOAD PASSENGERS AT NDLOVINI, OFF LOAD PASSENGERS AT MAHLUBI STORE, OFF LOAD PASSENGERS, BENEVA OFF LOAD PASSENGERS AT PULANGWENI, OFF LOAD PASSENGERS AT CHIBINI, OFF LOAD PASSENGERS AT ESPERANZA, OFF LOAD AT ENGEN GARAGE, OFF LOAD AT FNB AND STANDARD BANK, OFF LOAD PASSENGERS AT KISMET STORE, TURN RIGHT AT UMZINTO TAXI RANK, OFF LOAD PASSENGERS.



LGKZNG26-2018-OCT

REGION: ALL

1) **Application Number: APP0048179**

Applicant: MP MTIMKULU 3) ID NO. 6212065544087

Association: OSIZWENI TAXI ASSOCIATION

2) Gazette Number: LGKZNG26-2018-OCT

Applicant Address: 4) P O BOX 51999 **OSIZWENI KWAZULU NATAL**

Existing Licence Holder: NOT APPLICABLE 5)

ID NO. NOT APPLICABLE

Existing Licence Holder Address: 6)

NOT APPLICABLE

Type of application: ADD AUTHORISATIONS/ROUTES 7)

Operating Licence Number: 8)

LGKZN0103000277

9) Vehicle Type: MINIBUS 10) 1 X 15 (SEATED) + 0 (STANDING)

11) Region: AMAJUBA

- (A) OSIZWENI TAXI ASSOCIATION ROUTES TO NEWCASTLESTARTING POINTS1. FROM SECTION C 12.1 OSIZWENI (BOB'S SHOPPING COMPLEX) (A) TURN LEFT TO KHUZANI SHOPPING COMPLEX ON THE INTERSECTIONTURN LEFT TO MSOMI, PROCEED AND TURN RIGHT TO MAKHANYA ROAD, PROCEED TILL INTERSECTION AND TURN RIGHT FIVE STAR SHOPPINGCENTRE, TURN LEFT TO XOLANI HIGH SCHOOL ROAD, PROCEED TILLINTERSECTION AND TURN RIGHT TO EMPOMPINI CENTRE THEN TURNLEFT TO (R34) NEWCASTLE ROAD.(B) TURN RIGHT TO LONG HOMES AREA, PROCEED AND TURN LEFT TO TOPRANK, PROCEED UNTIL VALLEY CAFE INTERSECTION AND TURN RIGHTTO POLICE STATION ROAD AND ON THE INTERSECTION TURN LEFT TOWARD SIX. ZAMAZAMA, PROCEED TILL MAKHASANA INTERSECTION ANDTURN RIGHT, PROCEED AND TURN LEFT TO EMPOMPINI, TURN LEFT TO(R34)NEWCASTLE ROAD.(C) PROCEED TO OSIZWENI HIGH SCHOOL TURN LEFT AND TURN RIGHT TOTOP RANK, PROCEED TILL VALLEY CAFE INTERSECTION, PROCEEDTILL EGAGASINI GENERAL DEALER, PHUMLA MQASHI GENERAL DEALER, MAKHASANA GENERAL DEALER PROCEED AND TURN LEFT TO EMPOMPINIAREA AND TURN LEFT TO (R34)NEWCASTLE ROAD.TO NEWCASTLE.(A) PROCEED FROM MATHUKUSA INTERSECTION WITH (R34) NEWCASTLEROAD TILL N11 (NATIONAL RÒÁD)TURN TO LEFT TO N11 THEN TURNRIGHT TO LADYSMITH ROAD, ALLEN STREET AND TURN LEFT TOKIRKLAND STREET TURN RIGHT TO VOORTREKKER AND TO TONEWCASTLE TERMINUS AND RETURN.(B) PROCEED FROM MATHUKUSA INTERSECTION WITH (R34) NEWCASTLEROAD TILL INTERSECTION TURN RIGHT TO N11 (NATIONAL ROAD) ANDPROCEED TILL THE LEFT OFF-RAMP TO ALBERT WESSEL DRIVE ANDPROCEED TO THE THIRD INTERSECTION AND TURN RIGHT TOLADYSMITH ROAD, ALLEN STREET AND TURN LEFT TO EITHERMURCHISON OR KIRKLAND STREET TURN RIGHT TO VOORTREKKER ROADTO NEWCASTLE TERMINUS AND RETURN ALONG THE RESERVE ROUTE TOOSIZWENI.CONDITIONS: NO PICKING UP OR DROPPING OFF ON THE N34 AND N11.
- 12.2 (A) SEVENTIEN, TEKU, NINE MILES TILL MATHUKUSA INTERSECTION AND TURN RIGHT TO NEWCASTLE INDUSTRIAL, PROCEED WITH ASIPHEPHE ROAD TILL ALBERT WESSEL DRIVE ON THE THIRD INTERSECTION TURN RIGHT TO DIESEL STREET AND TURN RIGHT TO GUTENBERG ROAD AND TURN LEFT TO STEPHENSON STREET, PROCEED TILL INTERSECTION AND TURN LEFT TO MARCONI DRIVE. PROCEED AND TURN RIGHT TO ALBERT WESSEL DRIVE INTERSECTION, THEN TURN RIGHT TO FARADAY STREET AND TURN RIGHT TO INDUSTRIA STREET, PROCEED TILL INTERSECTION NEAR CEMETERY AND TURN LEFT TO VAN DER BIJLROAD AND TURN RIGHT TO HARDWICK STREET TURN LEFT TO EITHER HARDING STREET OR MURCHISON STREET ON SECOND INTERSECTION TURN RIGHT TO ALLEN STREET AND TURN LEFT TO KIRKLAND STREET AND TURN RIGHT TO VOORTREKKER ROAD AND PROCEED TILL NEWCASTLE TERMINUS AND RETURN TO OSIZWENI. (B) (I)PROCEED FROM MATHUKUSA INTERSECTION WITH (R34) NEWCASTLEROAD TILL N11 (NATIONAL ÌRÓÀD) TURN LEFT TO N11 THEN TURNRIGHT TO LADYSMÌTH ROAD, ALLEN STREET AND TURN LEFT TOKIRKLAND STREET TURN RIGHT TO VOORTREKKER ROAD AND TO NEWCASTLE TERMINUS AND RFTURN.

(II)PROCEED FROM MATHUKUSA INTERSECTION WITH (R34) NEWCASTLE ROAD TILL INTERSECTION TURN RIGHT TO N11 (NATIONAL ROAD) AND PROCEED TILL THE LEFT OFF-RAMP TO ALBERT WESSEL DRIVE AND PROCEED TO THE THIRD INTERSECTION AND TURN RIGHT TO LADYSMITH ROAD. ALLEN STREET AND TURN LEFT TO EITHER MURCHISON OR KIRKLAND STREET, TURN RIGHT TO VOORTREKKER ROAD TO NEWCASTLE TERMINUS AND RETURN.



LGKZNG26-2018-OCT

REGION: ALL

- 12.3 NEWCASTLE TO VRYHEID:FROM SIZWE TAXI RANK IN NEWCASTLE JOIN VOORTREKKER STREET LEFT INTO MURCHISON STREET RIGHT INTO ALLEN STREET CONTINUE ALONG LADYSMITH ROAD,LEFT INTO R23 RIGHT INTO UTRECHT ROAD RIGHT INTO R34 LEFT AT BLOOD RIVER TO R34 INTO VRYHEID CONTINUE ALONG KERK STREET TO THE STATION TAXI RANK IN VRYHEID AND RETURN OVER THE SAME ROUTE.TIME TABLE: AS AND WHEN REQUIRED TARIFF: AS PER AGREEMENT RESTRICTION: BETWEEN NEWCASTLE AND VRYHEID NO PERSONS WILL BEPICKED UP AND ALSO BETWEEN VRYHEID AND NEWCASTLE.
- 12.4 NEWCASTLE SUBURBS (EMAKHISINI) ROUTES CONDITIONS: PASSENGERS ARE LOADED AND OFF-LOADED ANYWHERE AT THEIR REQUEST. STARTING POINT NEWCASTLE TERMINUS FROM TERMINUS TURN LEFT TO VOORTREKKER ROAD AND TURN LEFT TO ALLEN STREET, PROCEED UNTIL DRAKENSBERG ROAD INTERSECTION AND TURN RIGHT TO DRAKENSBERG ROAD, PROCEED AND TURN LEFT TO TUGELA DRIVE AND TURN RIGHT TO VON ECK STREET, TURN LEFT TO AQUA-MARINE STREET AND TURN RIGHT TO AMETHYS STREET TURN RIGHT TO DRAKENSBERG ROAD, ON THE INTERSECTION TURN TO VICTORIA ROAD, PROCEED TILL HARDWICK STREET INTERSECTION AND TURN RIGHT TO MURCHISON ON THE SECOND INTERSECTION TURN RIGHT TO VOORTREKKER STREET, PROCEED TILL NEWCASTLE TERMINUS.
- 12.5 FROM NEWCASTLE TAXI RANK, TURN LEFT INTO KIRKLAND STREET, PROCEED STRAIGHT TO THE INTERSECTION AND TURN LEFT INTO ALLEN STREET, PROCEED AND TURN RIGHT INTO NEWCASTLE MALL AND RETURN ALONG THE SAME ROUTE IN REVERSE.
- 12.6 FROM TERMINUS TURN LEFT TO VOORTREKKER STREET AND TURN LEFT TO KIRKLAND STREET AND TURN LEFT TO ALLEN STREET, PROCEED TILL OFF-RAMP AND TURN LEFT TO N11 (NATIONAL ROAD) TO VOLKSRUST (NO PICKING UP OR DROPPING OFF IN VOLKRUST). FROM N11 PROCEED TILL LANGSNEK STREET, VOLKSRUST. PROCEED TILL JOUBERT STREET AND TURN LEFT TO DAN PIENAAR STREET AND TURN RIGHT TO R23 TO STANDERTON (NO PICKING UP OR DROPPING OFF IN STANDERTON). PROCEED TILL BOTHA STREET, STANDERTON. PROCEED TILL HANDEL STREET AND PROCEED TILL LOMBARD STREET AND TURN LEFT TO R23 TO HEIDELBERG (NO PICKING UP OR DROPPING OFF IN HEIDELBERG), R42 PAST NIGEL, R51 TO SPRINGS, PROCEED AND TURN LEFT TO N17 AND TURN LEFT TO R29 TO SPRINGS AND TURN LEFT TO ERMELO ROAD. PROCEED TILL SECOND AVENUE TURN RIGHT TO SPRINGS TAXI RANK (DROP OFF ON FORWARD JOURNEY ONLY). FROM THERE TURN RIGHT TO FIRST STREET AND TURN RIGHT TO SECOND STREET AND TURN LEFT TO FOURTH AVENUE AND PROCEED TILL R29. PROCEED TILL R51 TO BENONI AND TURN RIGHT TO PAUL KRUGER AND TURN LEFT TO MAIN REEF ROAD AND TURN LEFT TO WILSTEARD AVENUE AND TURN LEFT TO HARPUR EVE STREET AND TURN RIGHT TO BENONI STATION TAXI RANK. FROM BENONI STATION TAXI RANK TURN TO LUTON ROAD AND TURN RIGHT TO LIVERPOOL ROAD AND TURN LEFT TO LANCASTER ROAD, TURN RIGHT TO BIRMINGHAM ROAD TURN RIGHT TO LINCOLN STREET TURN LEFT TO COMMISSIONER STREET AND TURN LEFT TO VAN DYK ROAD. TURN RIGHT TO BARRY MARAIS ROAD AND TURN RIGHT TO R23 TO HEIDELBERG, RETURN VIA SAME ROADS AS FORWARD JOURNEY VIA HEIDELBERG, STANDERTON, VOLKSRUST.



GAZETTE

LGKZNG26-2018-OCT

| | Province of KwaZulu-Natal | | REGION: ALL |
|------|---|-------------------------------|--|
| 1) | Application Number: APP0085064 | 2) | Gazette Number: LGKZNG26-2018-OCT |
| 3) | Applicant: MA MATHENJWA ID NO. 5507165407080 Association: INGWAVUMA TAXI ASSOCIATION | 4) | Applicant Address: PRIVATE BAG 2203 INGWAVUMA 3968 |
| 5) | Existing Licence Holder: NOT APPLICABLE ID NO. NOT APPLICABLE | | Existing Licence Holder Address: NOT APPLICABLE |
| 7) | Type of application: NEW OPERATING LICENCE | | Operating Licence Number: NOTAVAILABLE |
| 9) | Vehicle Type: MINIBUS | 10) | 1 X 15 (SEATED) + 0 (STANDING) |
| 11) | Region: UMKHANYAKUDE | | |
| 12.1 | FROM BHAMBANANA TAXI RANK TO JOHANNESBURIGHT TO N2, PASS PONGOLA PASS PIET RETIEF, VIA BETHAL N17 VIA KINROSS ALENDRA AND SPR TURN LEFT TO RISSIK TURN RIGHT DE VILLIERS TO SLOVO TURN LEFT TO WOLMARANS AND TURN LIJOHANNESBURG. RETURN BACK SAME ROUTE. | , TURN IINGS. IO PAR | RIGHT INTO N17 PASS ERMELO VIA TRICHARD K CITY IN JOHANNESBURG OR TURN TO JOE |
| 12.2 | FROM BHAMBANANA TAXI RANK TURN LEFT TO P N2 PASS HLUHLUWE PASS MTUBATUBA AND TUR PASSENGERS. | | |
| 12.3 | FROM BHAMBANANA TAXI RANK TURN RIGHT INT INGWAVUMA BRIDGE NTAMBAYENGWE, PASS QH RANK. | | |
| 12.4 | FROM BHAMBANANA TAXI RANK TURN LEFT INTO JOZINI MALL TAXI RANK AND RETURN BACK USIN DROP. | | |
| 12.5 | FROM BHAMBANANA TAXI RANK TO MKUZE TURN JOZINI PICK AND DROP, NKONKONI TURN LEFT IN RETURNING BACK USING THE SAME ROUTE WITH THIS IS THE NEW ROUTE, THE DISTANCE FROM B MANYISENI. MASIBAMBISANE HAS GOT THE ROUT TAXI RANK. | ITO N2 . I PASSI SHAMBA | AND TURN LEFT TO MKUZE TAXI RANK ENGERS. NANI IS ABOUT THIRTY FIVE KILOMETERS TO |
| 12.6 | FROM BHAMBANANI TAXI RANK TURN LEFT TO P2 HLUHLUWE, PASS MTUBATUBA PASS EMPANGEN R102 STRAIGHT INTO YMCA TAXI RANK AND RETU PASSENGERS. | II, PASS | TONGAAT, PASS BALLITO, THEN LEFT TO |
| 12.7 | FROM BHAMBANANA TAXI RANK TURN LEFT INTO MSIYANE PICK AND DROP TURN RIGHT UP TO JOZ ROUTE WITH PASSENGERS. | | |
| 12.8 | FROM BHAMBANANA TAXI RANK TURN RIGHT INT MAKWAKWA PICK AND DROP TURN LEFT INTO P4 NDUMO TAXI RANK | | |
| 12.9 | BRIDGE, TURN LEFT INTO D850 NYAMANE PICK AI AND DROP PROCEED STRAIGHT UP TO MSIYANE USING THE SAME ROUTE. | ND DRO TAXI R | OP PASS NYAMANE, PASS THEMBELIHLE PICK ANK AND RETURN BACK WITH PASSENGER |
| 12.1 | O FROM BHAMBANANA TAXI RANK TURN RIGHT INTO MAKWAKWA PICK AND DROP, PASS SKHEMELELE DROP,EZAMGOMENI ROAD PASS CIRCLE JOIN R2 RETURN BACK WITH PASSENGERS USING THE SA | PICK A 2 STRA | AND DROP, PASS PHELANDABA PICK AND IGHT UP TO KWANGWANASE TAXI RANK AND |
| 12.1 | 1 FROM BHAMBANANA TAXI RANK TURN LEFT TO P N2 PASS HLUHLUWE, PASS MTUBATUBA AND TUF RANK (BOXER) DROP OFF AND RETURN BACK US | RN LEF | TTO R102 TURN RIGHT TO EMPANGENI TAXI |



LGKZNG26-2018-OCT

REGION: ALL

| 12.12 | FROM BHAMBANANA TAXI RANK TURN RIGHT INTO P522/1, TURN LEFT INTO P443 PASS BRIDGE PICK AND DROP TURN RIGHT INTO D1840 NONJINJIKAZI PICK AND DROP PASS MBANDLENI PICK AND DROP, MANYISENI D1842 TURN RIGHT INTO D1884 PROCEED TO EKUHLEHLENI DROP OFF AND PICK UP AND RETURN BACK WITH PASSENGERS USING THE SAME ROUTE. |
|-------|---|
| 12.13 | FROM BHAMBANANA TAXI RANK TURN LEFT INTO P522/ THEN TURN LEFT INTO D2037 PICK AND DROP TURN RIGHT INTO D1836 PASS KWAMBUZI PICK AND DROP, PASS MZIYENI STRAIGHT UP TO SHEMULA TAXI RANK AND RETURN WITH PASSENGERS USING THE SAME ROUTE |
| 12.14 | FROM BHAMBANANA TAXI RANK TURN LEFT INTO D2038 PROCEED STRAIGHT UP TO SHUKELA TAXI RANK PICK AND DROP AND RETURN BACK USING THE SAME ROUTE WITH PASSENGERS. FROM BHAMBANANA TAXI RANK TURN LEFT INTO P522/ THEN TURN LEFT INTO D2037 PICK AND DROP TURN RIGHT INTO D1836 PASS KWAMBUZI PICK AND DROP, PASS MZIYENI STRAIGHT UP TO SHEMULA TAXI RANK AND RETURN WITH PASSENGERS USING THE SAME ROUTE |
| 12.15 | FROM BHAMBANANA TAXI RANK TURN RIGHT INTO P522/1, TURN LEFT INTO P443 PICK AND DROP TURN LEFT INTO D1837 PICK AND DROP PROCEED STRAIGHT TO GWALIWENI TAXI RANK AND RETURN BACK USING THE SAME ROUTE. |
| 12.16 | FROM BHAMBANANA TAXI RANK TURN LEFT TO P522/1 PASS JOZINI, PASS NKONKONI TURN RIGHT TO PONGOLA AND RETURN BACK USING THE SAME ROUTE WITH PASSENGERS. |
| 12.17 | FROM BHAMBANANA TAXI RANK TO MKUZE TURN LEFT INTO P522/1 MABHONOYINI PICK AND DROP TO JOZINI PICK AND DROP, NKONKONI TURN LEFT INTO N2 AND TURNS LEFT TO MKUZE TAXI RANK RETURNING BACK USING THE SAME ROUTE WITH PASSENGERS |



LGKZNG26-2018-OCT

| | AND SAME | Province of KwaZulu- | Natal | | REGION: ALL |
|------|---|--|---|--|--|
| 1) | Application | Number: APP0085068 | | 2) | Gazette Number: LGKZNG26-2018-OCT |
| 3) | ID NO. 55071 | IA MATHENJWA 65407080 INGWAVUMA TAXI AS | SOCIATION | 4) | Applicant Address: PRIVATE BAG 2203 INGWAVUMA 3968 |
| 5) | Existing Licence Holder: NOT APPLICABLE ID NO. NOT APPLICABLE | | 6) | Existing Licence Holder Address: NOT APPLICABLE | |
| 7) | Type of application: NEW OPERATING LICENCE 8 | | | 8) | Operating Licence Number: NOTAVAILABLE |
| 9) | Vehicle Type | : MINIBUS | | 10) | 1 X 14 (SEATED) + 0 (STANDING) |
| 11) | Region: UM | KHANYAKUDE | | | |
| 12.1 | RIGHT TO VIA BETH TURN LE SLOVO T JOHANNI | O N2, PASS PONGOLA I IAL N17 VIA KINROSS A FT TO RISSIK TURN RIG URN LEFT TO WOLMAR | PASS PIET RETIEF, ALENDRA AND SPR GHT DE VILLIERS T | TURN INGS. O PARI | JRN LEFT INTO P522/1 PASS NKONKONI TURN RIGHT INTO N17 PASS ERMELO VIA TRICHARD K CITY IN JOHANNESBURG OR TURN TO JOE HARRISON TO DE VILLIERS TO PARK CITY IN |
| 12.2 | | HLUHLUWE PASS MTU | | | ASS JOZINI, PASS NKONKONI TURN LEFT INTO TO R618 SUNROSH ROAD WITH |
| 12.3 | | | | | /1, TURN LEFT P443 STRAIGHT PASS PICK AND DROP UP TO INGWAVUMA TAXI |
| 12.4 | | | | | PASS JOZINI, TURN LEFT INTO P449 UP TO SAME ROUTE WITH PASSENGERS PICK AND |
| 12.5 | JOZINI PI RETURNI THIS IS T | CK AND DROP, NKONK NG BACK USING THE S HE NEW ROUTE, THE I INI. MASIBAMBISANE H | ONI TURN LEFT IN SAME ROUTE WITH DISTANCE FROM B | TO N2 / I PASSE HAMBA | NTO P522/1 MABHONOYINI PICK AND DROP TO AND TURN LEFT TO MKUZE TAXI RANK ENGERS. ANANI IS ABOUT THIRTY FIVE KILOMETERS TO MANYISE BUT THEY ARE STARTING AT MKUZE |
| 12.6 | HLUHLUV | VE, PASS MTUBATUBA RAIGHT INTO YMCA TA: | PASS EMPANGEN | I, PASS | SS JOZINI, PASS NKONKONI TURN TO N2 PASS S TONGAAT, PASS BALLITO, THEN LEFT TO CK USING THE SAME ROUTE WITH |
| 12.7 | MSIYANE | | | | STRAIGHT AT MABHANOYINI PICK AND DROP XI RANK AND RETURN BACK USING THE SAME |
| 12.8 | MAKWAK | | | | /1, TURN RIGHT INTO P522/2 PASS KHASINI PICK AND DROP STRAIGHT UP TO |
| 12.9 | BRIDGE, AND DRO USING TH | TURN LEFT INTO D850 OP PROCEED STRAIGH HE SAME ROUTE. | NYAMANE PICK AN T UP TO MSIYANE | ND DRC TAXI RA | /1, TURN LEFT INTO P443 PASS INGWAVUMA DP PASS NYAMANE, PASS THEMBELIHLE PICK ANK AND RETURN BACK WITH PASSENGER |
| 12.1 | MAKWAK DROP,EZ | WA PICK AND DROP, F | PASS SKHEMELELE SS CIRCLE JOIN R2 | PICK A 2 STRA | /1, TURN RIGHT INTO P522/2 PASS AND DROP, PASS PHELANDABA PICK AND NIGHT UP TO KWANGWANASE TAXI RANK AND OUTE. |
| 12.1 | N2 PASS | HLUHLUWE, PASS MT | UBATUBA AND TUF | RN LEFT | ASS JOZINI, PASS NKONKONI TURN LEFT TO T TO R102 TURN RIGHT TO EMPANGENI TAXI E SAME ROUTE WITH PASSENGERS. |



LGKZNG26-2018-OCT

REGION: ALL

| 12.12 | FROM BHAMBANANA TAXI RANK TURN RIGHT INTO P522/1, TURN LEFT INTO P443 PASS BRIDGE PICK AND DROP TURN RIGHT INTO D1840 NONJINJIKAZI PICK AND DROP PASS MBANDLENI PICK AND DROP, MANYISENI D1842 TURN RIGHT INTO D1884 PROCEED TO EKUHLEHLENI DROP OFF AND PICK UP AND RETURN BACK WITH PASSENGERS USING THE SAME ROUTE. |
|-------|---|
| 12.13 | FROM BHAMBANANA TAXI RANK TURN LEFT INTO P522/ THEN TURN LEFT INTO D2037 PICK AND DROP TURN RIGHT INTO D1836 PASS KWAMBUZI PICK AND DROP, PASS MZIYENI STRAIGHT UP TO SHEMULA TAXI RANK AND RETURN WITH PASSENGERS USING THE SAME ROUTE |
| 12.14 | FROM BHAMBANANA TAXI RANK TURN LEFT INTO D2038 PROCEED STRAIGHT UP TO SHUKELA TAXI RANK PICK AND DROP AND RETURN BACK USING THE SAME ROUTE WITH PASSENGERS. FROM BHAMBANANA TAXI RANK TURN LEFT INTO P522/ THEN TURN LEFT INTO D2037 PICK AND DROP TURN RIGHT INTO D1836 PASS KWAMBUZI PICK AND DROP, PASS MZIYENI STRAIGHT UP TO SHEMULA TAXI RANK AND RETURN WITH PASSENGERS USING THE SAME ROUTE |
| 12.15 | FROM BHAMBANANA TAXI RANK TURN RIGHT INTO P522/1, TURN LEFT INTO P443 PICK AND DROP TURN LEFT INTO D1837 PICK AND DROP PROCEED STRAIGHT TO GWALIWENI TAXI RANK AND RETURN BACK USING THE SAME ROUTE. |
| 12.16 | FROM BHAMBANANA TAXI RANK TURN LEFT TO P522/1 PASS JOZINI, PASS NKONKONI TURN RIGHT TO PONGOLA AND RETURN BACK USING THE SAME ROUTE WITH PASSENGERS. |
| 12.17 | FROM BHAMBANANA TAXI RANK TO MKUZE TURN LEFT INTO P522/1 MABHONOYINI PICK AND DROP TO JOZINI PICK AND DROP, NKONKONI TURN LEFT INTO N2 AND TURNS LEFT TO MKUZE TAXI RANK RETURNING BACK USING THE SAME ROUTE WITH PASSENGERS |



LGKZNG26-2018-OCT

REGION: ALL

1) Application Number: APP0091328

Applicant: CA NGUBANE
 ID NO. 7101170345085

Association: DURBAN & DISTRICT TAXI ASSOCIATION

5) Existing Licence Holder: NOT APPLICABLE

ID NO. NOT APPLICABLE

2) Gazette Number: LGKZNG26-2018-OCT

4) Applicant Address: 26975 IMPOLA MILKY DASSENHOEK 3610

Existing Licence Holder Address:

NOT APPLICABLE

7) Type of application: NEW OPERATING LICENCE

9) Vehicle Type: MINIBUS TAXI

8) Operating Licence Number: NOTAVAILABLE

10) 1 X 9-16 (SEATED) + 0 (STANDING)

11) Region: DURBAN CENTRAL

12.1 FROM DURBAN TO PIETERMARITZBURG

INBOUND

FROM APPROVED TAXI RANK ON ALICE STREET, TURN RIGHT INTO GREY STREET, AND FROM APPROVED TAXI RANK 38, GREY STREET, PROCEED ALONG GREY STREET, TURN RIGHT INTO LEOPOLD STREET, INTO CANNONGATE ROAD, RIGHT INTO N3, ALONG THE N3, AND ARRIVING AT OFFRAMP INDICATING PIETERMARITZBURG, TURN LEFT INTO GREYTOWN ROAD, PROCEED UP UNTIL ARRIVING AT MARKET SQUARE ON CHURCH STREET AND RANK.

6)

CONDITIONS

PASSENGERS TO BE DROPPED OFF ONLY AT DESIGNATED MINIBUS TAXI STOPPING AREA AND NO PICKING UP OF PASSENGERS IN THE PINETOWN AREA.

OUTBOUND

FROM MARKET SQUARE RANK, PROCEED ALONG CHURCH STREET, RIGHT INTO N3, PROCEED ALONG N3, LEFT M13, LEFT OLD MAIN ROAD, RIGHT CROMPTON STREET, LEFT INTO M13, LEFT INTO N3, LEFT INTO BEREA ROAD NORTH, INTO OLD DUTCH ROAD, BECOMING ALICE STREET, INTO RANK 22. FROM RANK 38, PROCEED ALONG ALICE STREET, INTO LEFT ALBERT STREET, LEFT INTO LORNE STREET, LEFT GREY STREET AND RANK.

12.2 FROM DURBAN TO GREYTOWN

INBOUND

FROM APPROVED TAXI RANK ON ALICE STREET RANK 22, TURN RIGHT INTO GREY STREET, AND FROM APPROVED TAXI RANK 38 ON GREY STREET, PROCEED ALONG GREY STREET, TURN RIGHT INTO LEOPOLD STREET, INTO CANNONGATE ROAD, RIGHT INTO N3, PROCEED ALONG THE N3, AND ARRIVING AT OFF-RAMP INDICATING PIETERMARITZBURG, TURN RIGHT GREYTOWN ROAD, PROCEED ALONG GREYTOWN ROAD, INTO GREYTOWN AND RANK.

OUTBOUND

FROM GREYTOWN RANK, PROCEED ALONG GREYTOWN ROAD, LEFT INTO N3, PROCEED ALONG N3, LEFT M13, LEFT OLD MAIN ROAD, RIGHT CROMPTON STREET, LEFT M13, LEFT N3, LEFT BEREA ROAD NORTH, INTO OLD DUTCH ROAD, BECOMING ALICE STREET, INTO RANK 22, RANK 38, PROCEED ALONG ALICE STREET, LEFT ALBERT STREET, LEFT LORNE STREET, LEFT GREY STREET AND RANK.



LGKZNG26-2018-OCT

REGION: ALL

12.3 FROM DURBAN TO BULWER

INBOUND

FROM APPROVED TAXI RANK ON ALICE STREET RANK 22, TURN RIGHT INTO GREY STREET, AND FROM APPROVED TAXI RANK 38 ON GREY STREET PROCEED ALONG GREY STREET, TURN RIGHT INTO LEOPOLD STREET, INTO CANNONGATE ROAD, RIGHT INTO N3, ALONG THE N3, FROM THE N3 DRIVE ALONG THE ROAD TO BULWER.

OUTBOUND

FROM BULWER DRIVE ALONG TOWARDS THE N3, TURN RIGHT INTO N3, PROCEED ALONG N3, AND TURN LEFT OLD MAIN ROAD, RIGHT CROMPTON STREET, LEFT INTO M13, LEFT INTO N3, LEFT INTO BEREA ROAD NORTH, INTO OLD DUTCH ROAD, BECOMING ALICE STREET, INTO RANK 22, RANK 38, PROCEED ALONG ALICE STREET, LEFT INTO ALBERT STREET, LEFT INTO LORNE STREET, LEFT INTO GREY STREET AND RANK.

12.4 FROM APPROVED TAXI RANK NO 22 IN ALICE STREET(JOHANNES NKOSI), LEFT TO MASABALALA YENGWA STEET, CROSS ARGYLE ROAD AND JOIN M4, RIGHT TO N2 PROCEED UNTIL REACHING DOKODWENI PLAZA OFFRAMP AND JOIN R34, PASS GINGINDLOVU, PASS ESHOWE, PASS MELMOTH, PASS GLUCKSTAD, BEFORE VRYHEID TURN LEFT TO R33, PASS PAULPIETERSBURG, PASS PIET RETIEF, PASS AMSTERDAM, RIGHT TO N17, LEFT TO R541, PASS BADPLAAS, RIGHT TO R3G, LEFT TO R40, RIGHT TO OLD PRETORIA ROAD, PROCEED UNTIL REACHING NELSPRUIT TAXI RANK AND RETURN ON THE SAME ROUTE TO DURBAN.



LGKZNG26-2018-OCT

REGION: ALL

| | | | REGION: ALL |
|------|--|-----------------|---|
| 1) | Application Number: APP0092639 | 2) | Gazette Number: LGKZNG26-2018-OCT |
| 3) | Applicant: SS BASI ID NO. 8410025435085 Association: BHEKISIZWE TAXI ASSOCIATION | 4) | Applicant Address: PO BOX 605 NKANDLA KWA ZULU NATAL |
| 5) | Existing Licence Holder: NOT APPLICABLE ID NO. NOT APPLICABLE | | 3855 Existing Licence Holder Address: NOT APPLICABLE |
| 7) | Type of application: ADD AUTHORISATIONS/ROUTES | 8) | Operating Licence Number: LGKZN0703000022 |
| 9) | Vehicle Type: MINIBUS | 10) | 1 X 15 (SEATED) + 0 (STANDING) |
| 11) | Region: UTHUNGULU | | |
| 12.1 | BHEKISIZWE TO GREYTOWN (ALTERNATIVE) | | |
| | FROM BHEKISIZWE TAXI RANK TURN LEFT INTO P1 DRIFT GO STRAIGHT WITH P16/3, TURN RIGHT INTO TO GREYTOWN TAXI RANK. | | |
| 12.2 | BHEKISIZWE TO GREYTOWN. | | |
| | FROM BHEKISIZWE TAXI RANK TURN RIGHT INTO F BREACH, NHLOSHANA VILLAGE, TURN RIGHT INTO INTO R74 UP TO GREYTOWN DROP OFF AND RETU ROUTES. | D L186 | 4 TURN LEFT INTO P17 STRAIGHT TURN RIGHT |
| 12.3 | BHEKISIZWE TO PHOLELA | | |
| | FROM BHEKISIZWE TAXI RANK TURN LEFT INTO P1 UP TO PHOLELA PICK AND DROP. | 16/3, T | URN RIGHT INTO D878 TURN LEFT INTO L1634 |
| 12.4 | BHEKISIZWE TO DINA | | |
| | FROM BHEKISIZWE TAXI RANK TURN RIGHT INTO F NHLOSHANA UP TO DINI NTULI PICK AND DROP. | P16/2 T | TURN RIGHT INTO D878 PASS MFONGOSI, |
| 12.5 | BHEKISIZWE TO SHOBALENYATHI. | | |
| | FROM BHEKISIZWE TAXI RANK TURN LEFT INTO P1 SHOBALENYATHI PICK AND DROP. | 16/2 TU | JRN LEFT INTO D1566 STRAIGHT UP TO |
| 12.6 | BHEKISIZWE TO TUGELA FERRY | | |
| | FROM BHEKISIZWE TAXI RANK TURN RIGHT INTO F MFONGOSI, NHLOSHANA THEN TURN RIGHT INTO GO STRAIGHT UP TO TUGELA FERRY TAXI RANK D USING THE SAME ROUTE. | L1864 | GO STRAIGHT, TURN RIGHT INTO P17 & THEN |
| 12.7 | BHEKISIZWE TO BALOYI. | | |
| | FROM BHEKISIZWE TAXI RANK TURN LEFT INTO P1 | 16/3 P <i>A</i> | ASS EKHOMBE PICK AND DROP UP TO BALOYI. |
| 12.8 | BHEKISIZWE TO NKANDLA. | | |
| | FROM BHEKISIZWE TAXI RANK TURN LEFT INTO P1 PICK AND DROP TURN RIGHT INTO P707 PASS NSU UP TO NKANDLA TAXI RANK DROP OFF AND RETUI ROUTE. | JZE, SI | KHALENI SEBOMVU,TURN RIGHT INTO P50,3 |
| 12.9 | BHEKISIZWE TO MFONGOSI | | |
| | FROM BHEKSIZWE TAXI RANK TURN RIGHT INTO P MFONGOSI PICK AND DROP. | 16/2 T | URN RIGHT INTO D878 GO STRAIGHT UP TO |
| | | | |



LGKZNG26-2018-OCT

REGION: ALL

| 12.10 | BHEKISIZWE TO NTINGWE |
|-------|---|
| | FROM BHEKISIZWE TAXI RANK TURN LEFT INTO P16/3 TURN RIGHT INTO P90 GO STRAIGHT PASS MACHANCA TURN RIGHT INTO D 1572 STRAIGHT UP TO NTINGWE PICK UP AND DROP AND RETURN BACK WITH PASSENGERS. |
| 12.11 | BHEKISIZWE TO EMVUTSHINI |
| | FROM BHEKISIZWE TAXI RANK TURN LEFT INTO P16/3 TURN RIGHT INTO P90 GO STRAIGHT PASS MACHANCA THEN TURN LEFT INTO D1633 NOMDWESHU UP TO EMMVUTSHINI PICK AND DROP. |
| 12.12 | BHEKISIZWE TO MACHANCA |
| | FROM BHEKISIZWE TAXI RANK TURN LEFT INTO P16/2 TURN RIGHT INTO D879 PASS EZIMPISINI UP TO MACHANCA PICK AND DROP. |
| 12.13 | BHEKISIZWE TO EMPANGENI |
| | FROM BHEKISIZWE TAXI RANK TURN RIGHT INTO P16/3 TURN RIGHT INTO P90 GO DOWN NSUZE RIVER PASS VULEKA STRAIGHT UP TO STOP SIGN, TURN LEFT INTO P50/3 TURN RIGHT INTO R68/P226 STRAIGHT JOIN ON THE RIGHT HAND SIDE INTO R66 STRAIGHT DOWN PASS ENKWALINI TURN LEFT INTO R34 UP TO A-RANK TAXI RANK. |



LGKZNG26-2018-OCT

REGION: ALL

1) Application Number: APP0097182

3) Applicant: LD NJIYELA ID NO. 5408105580088

Association: UMZIMKHULU TAXI OWNERS

ASSOCIATION

5) Existing Licence Holder: NOT APPLICABLE

ID NO. NOT APPLICABLE

2) Gazette Number: LGKZNG26-2018-OCT

4) Applicant Address: P O BOX 667 UMZIMKHULU KWA-ZULU NATAL 3297

6) Existing Licence Holder Address:

NOT APPLICABLE

7) Type of application: NEW OPERATING LICENCE 8) Operating Licence Number: NOTAVAILABLE

9) Vehicle Type: MINIBUS 10) 1 X 15 (SEATED) + 0 (STANDING)

11) Region: SISONKE

12.1 UMZIMKHULU RIVERSIDE TO KOKSTAD.

FROM UMZIMKHULU(RIVERSIDE) TAXI RANK PROCEED AND PASS NYANISWENI LOCATION CROSS RAILWAY LINE PROCEED SIDIKEDENI LOCATION PROCEED AND PASS EGITON LOCATION PROCEED AND PASS MALENGE BRIDGE PROCEED AND NTSIKENI POLICE STATION PROCEED AND PASS BAWINILE STORE AND PASS BHISHOBI PROCEED AND PASS ZAMA STORE AND CROSS MARHEWENI BRIDGE PROCEED AND PASS NOMARHANKANA LOCATION PROCEED AND PASS MKANGALA LOCATION, DONTSU MLEZANA PROCEED AND PASS DRSSIN LOCATION AND PASS MABHOKISI FARM PROCEED AND PASS MARHELANE GARAGE PROCEED AND PASS DIKOKO FARM PROCEED AND PASS ETRICK PROCEED AND PASS KWAKHATHI FARM PROCEED AND PASS KARK POST PROCEED AND PASS TSHAYAMOYA ROAD PROCEED AND PASS MT CARRY SCHOOL AND PASS SHELL GARAGE PROCEED AND PASS POLICE STATION TURN LEFT TO KOKSTAD TAXI RANK AND RETURN ON THE SAME ROUTE.THERE ARE PICK-UPS AND DROP-OFF ALONG THE WAY.

- 12.2 FROM UMZIMKULU TO DESTINATION :HARDING FROM UMZIMKULU TAXI RANK TURN RIGHT JOIN R56 PROCEED AND PASS CLYDESDALE PROCEED AND PASS IBISI TOWNSHIP PROCEED AND PASS RIETVLEI SECONDARY SENIOR SECONDARY SCHOOL PROCEED AND TURN RIGHT TO RIETVLEI TAXI RANK AND HOSPITAL THERE ARE DROP-OFF AND PICK-UPS RETURN BACK AND TURN RIGHT JOIN R56 PROCEED ABND TURN LEFT AT MAGALELA JOIN N2 DROP -OFF AND PICK-UPS PROCEED AND TURN RIGHT JOIN MARCHISON STREET AND CROSS MASGRAVE STREET PROCEED AND TURN LEFT JOIN FIELD STREET TO HARDING TAXI RANK AND RETURN ON THE SAME ROUTE.
- 12.3 FROM UMZIMKULU TAXI RANK TURN RIGHT JOIN R576 PROCEED PASS CLYDSDALE J.S.S. PROCEED AND PASS IBISI/ SHIP PROCEED AND PASS RIETVLEI LOCATION PROCEED AND PASS NGQUMARHENI JUCTION PROCEED AND TURN RIGHT JOIN R56, PASS WIMPY PROCEED AND JOIN HOPE STREET TURN RIGHT JOIN DOWER STREET TO KOKSTAD TAXI RANK AND RETURN ON THE SAME ROUTE.
- 12.4 FROM UMZIMKULU TAXI RANK TURN RIGHT JOIN R576 PROCEED AND PASS CLYDSDALE J.S.S. PROCEED AND PASS IBISI/SHIP PROCEED PASS RIETVLEI LOCATION PROCEED AND PASS, NGQUMARHENI JUNCTION PROCEED AND TURN RIGHT JOIN R56, PASS WIMPY PROCEED AND JOIN HOPE STREET PROCEED TURN RIGHT JOIN DOWER STREET TO KOKSTAD TAXI RANK AND RETURN ON THE SAME ROUTE.
- 12.5 FROM: UMZIMKULU TO DESTINATION: MATATIELE FROM UMZIMKULU TAXI RANK TURN RIGHT JOIN R56 PASS CLYDESDALE PROCEED AND PASS IBISI TOWNSHIP, RIETVLEI LOCATION PROCEED AND TURN RIGHT JOIN R56 PASS WIMPY, PROCEED JOIN HOPE STREET PROCEED AND TURN LEFT JOIN R56 PASS CEDAVILLE PROCEED AND TURN RIGHT JOIN MARKET STREET TO MATATIELE TAXI RANK AND RETURN ON THE SAME ROUTE.
- 12.6 FROM UMZIMKHULU TAXI RANK TURN LEFT JOIN R56 PASS IXOPO PROCEED AND PASS RICHMOND PROCEED AND PASS THORNVILLE PROCEED AND JOIN ALEXANDER PROCEED TURN LEFT JOIN CHIEF ALBERT STREET PROCEED TURN RIGHT JOIN LANGALIBALELE STREET PROCEED TURN LEFT JOIN BOSCHOF TURN LEFT TO SHOPRITE PIETERMARITZBURG TAXI RANK AND RETURN ON THE SAME ROUTE.



LGKZNG26-2018-OCT

REGION: ALL

12.7 UMZIMKHULU TO DURBAN

UMZIMKHULU TAXI RANK TURN LEFT JOIN R56 PROCEED PASS IXOPO PASS RICHMOND PROCEED AND TURN RIGHT JOIN UMLAAS ROAD AND JOIN N3 PASS CAMPERDOWN PASS MARIAN HILL TOLL PLAZA PROCEED AND TURN LEFT TO M1 RICHMOND ROAD OFF RAMP TURN LEFT TO RICHMOND ROAD PROCEED JOIN M31 OLD MAIN ROAD (DROP OFF) AND PROCEED AND TURN RIGHT TO CROMPTON ROAD TURN LEFT TO M13 PROCEED AND TURN RIGHT TO BEREA ROAD JOIN WEST STREET AND TURN LEFT TO BROOK ROAD AND TURN TO DURBAN THEATRE LANE TAXI RANK.

PINETOWN ALTERNATIVE ROUTE:FROM UMZIMKULU TAXI RANK TURN RIGHT JOIN R56 PASS IXOPO,PASS RICHMOND TURN RIGHT TO UMLAAS ROAD JOIN N3 TAKE M13 OFF RAMP PROCEED ON M13 TURN LEFT TO M31 OLD MAIN ROAD (DROP OFF PROCEED AND TURN RIGHT TO CROMPTON TURN LEFT TO M13 JOIN N3 PROCEED TURN RIGHT TO BEREA ROAD JOIN WEST STREET AND TURN LEFT TO BROOK ROAD AND TURN RIGHT TO DURBAN THEATRE LANE TAXI RANK.

RETURN ROUTE:FROM THEATRE LANE TAXI RANK JOIN WEST STREET TURN LEFT TO RUSSELL STREET TURN LEFT TO PINE STREET JOIN N3 PASS MARIAN HILL, PASS CAMPER DOWN TURN LEFT TO UMLAAS ROAD TURN LEFT TO R56 PASS RICHMOND PASS IXOPO PROCEED TURN RIGHT TO UMZIMKHULU TAXI RANK.

- 12.8 FROM UMZIMKULU TAXI RANK TURN RIGHT JOIN R56 PASS CLYDESDALE LOCATION PROCEED AND PASS IBISI LOCATION PROCEED AND PASS RIETVLEI LOCATION AND HOSPITAL PROCEED AND TURN LEFT JOIN N2 PASS MT. AYLIFF PASS MT. FRERE. THERE ARE DROP OFFS, PASS QUMBU. THERE ARE DROP OFFS PROCEED AND PASS TSOLO BRANCH PROCEED PASS NORTH CREST CROSS UMTATA BRIDGE PROCEED AND TURN RIGHT. JOIN EAGLE STREET TO UMTATA MAIN TAXI RANK AND RETURN ON THE SAME ROUTE.
- 12.9 FROM UMZIMKHULU TAXI RANK TURN LEFT JOIN R56 PROCEED AND PASS CARISBROOK STATION PROCEED AND PASS AND HOPEWELL BRANCH AND TURN LEFT JOIN MARGARET STREET PASS IXOPO HIGH SCHOOL PROCEED AND PASS KFC AND TURN RIGHT TO IXOPO TAXI RANK AND RETURN ONTHE ROUTE.
- N.B:THERE ARE PICK-UPS AND DROP-OFFS ALONG THE WAY.
- DEPART FROM RIVERSIDE TO DESTINATION HARDING FROM UMZIMKULU (RIVERSIDE) TAXI RANK 12.10 PROCEED AND PASS NYANISWENI LOCATION CROSS RAILWAY LINE PROCEED AND PASS SIDIKIDENI LOCATION, PROCEED AND PASS EGITON LOCATION, PROCEED AND PASS NTSIKENI PROCEED MALENGE BRIDGE PROCEED AND PASS BAWINILE STORE PROCEED AND PASS BHISHOBHI TRIBAL AUTHORITY PROCEED AND PASS ZAMA STORE AND CROSS MARHEWINI BRIDGE PROCEED AND PASS NOMARHANJANA LOCATION PROCEED AND PASS MAKANGALA LOCATION, DONTSU MLENZANA PROCEED TURN LEFT TO SINGISI FOREST PRODUCT PASS MPHURHU PLANTATION. NGUNJINI. NJUNGA, SEKELAN NCAMBELE KWAMADLATHU FARM, REDSDALE LOCATION, KWAFILE LOCATION LANGEWAGHT PLANTATION PROCEED TO NGQUMARHENI JUCTION TURN LEFT JOIN R56 PROCEED AND PASS MDLANTSIMBI FOREST AND THEN PASS ENGELE FOREST AND PASS MAGALELA SERVICE STATION TURN RIGHT JOIN N2 PROCEED AND PASS FOREST PLANTATION AND PASS GUY SAWMILL PROCEED AND PASS WEZA JUNCTION PROCEED AND TURN RIGHT JOIN MURCHISON PROCEED AND CROSS STOP STREET, CROSS MUSGRAVE STREET PROCEED AND TURN LEFT JOIN FIELD STREET TO HARDING TAXI RANK AND RETURN ON THE SAME ROUTE NB:THERE ARE PICK UPS AND DROP OFFS ALONG THE WAY.
- 12.11 FROM:UMZIMKULU RIVERSIDE TO DESTINATION:PIETERMARITZBURG FROM UMZIMKULU RIVERSIDE TAXI RANK JOIN T8 ROAD PROCEED AND PASS CREIGHTON PROCEED AND JOIN R612 PROCEED AND JOIN R56 PROCEED AND PASS RICHMOND PROCEED AND JOIN ALEXANDER ROAD PROCEED AND TURN LEFT JOIN CHIEF ALBERT LUTHULI STREET TURN RIGHT JOIN LANGALIBALELE STREET TURN LEFT JOIN BOSCHOFF STREET TURN LEFT TO PIETERMARIZBURG TAXI RANK AND RETURN ON THE SAME ROUTE.
- 12.12 FROM UMZIMKULU RIVERSIDE TO DESTINATION: DURBAN FROM UMZIMKULU RIVERSIDE TAXI RANK JOIN T8 PROCEED PASS CREIGHTON AND JOIN R612 TURN RIGHT PROCEED PASS R612 TURN RIGHT PROCEED PASS IXOPO TURN LEFT JOIN R56 PROCEED PASS RICHMOND PROCEED AND TURN TO UMLAZI ROAD PROCEED AND JOIN N3 AND PASS COMPERDOWN PROCEED AND TURN LEFT TO RICHMOND ROAD DROP-OFF AND PROCEED TURN RIGHT TO CROMPTON ROAD, TURN LEFT TO M13 PROCEED TO JOIN N3 PROCEED TURN RIGHT TO BEREA ROAD AND TURN LEFT JOIN WEST STREET TURN LEFT TO DURBAN THEATRE LANE AND RETURN ON THE SAME ROUTE.

 NB.THERE ARE DROP OFFS ALONG THE WAY.



LGKZNG26-2018-OCT

REGION: ALL

| 12.13 | UMZIMKULU(RIVERSIDE) TO DESTINATION: UMZIMKULU TAXI RANK FROM UMZIMKULU RIVERSIDE TAXI | |
|-------|--|--|
| | RANK JOIN T8 ROAD PROCEED AND PASS MALENE SAW MILL PROCEED AND CROSS NGWANGWANE | |
| | BRIDGE PROCEED AND PASS SANYONGWANA HIGH SCHOOL PROCEED AND CROSS UMZIMKULU | |
| | BRIDGE PROCEED PASS MONDI, CREIGHTON PROCEED TURN RIGHT JOIN T52 PROCEED AND PASS | |
| | MAHEHLE LOCATION PROCEED AND PASS NCOMANI HIGH SCHOOL PROCEED AND TURN RIGHT TO | |
| | JOIN R56 AND TURN RIGHT TO UMZIMKULU TAXI RANK AND RETURN ON THE SAME ROUTE. | |

12.14 UMZIMKULU (RIVERSIDE) TO DESTINATION:IXOPO FROM UMZIMKULU RIVERS TAXI RANK JOIN T8
ROAD PROCEED AND PASS MALENGE SAW MILL PROCEED AND CROSS NGWANGWANE BRIDGE
PROCEED AND PASS SONYONGWANA HIGH SCHOOL PROCEED AND CROSS UMZIMKULU BRIDGE
PROCEED AND PASS MONDI PROCEED AND PASS CREIGHTON PROCEED AND PASS MEALIES
FACTORY JOIN R612 PROCEED AND PASS TREATED TIMBER PROCEED AND PASS ESKOM PROCEED
CLOVER SA PROCEED AND TURN RIGHT JOIN MARGARET ROAD AND TURN LEFT TO IXOPO TAXI RANK
AND RETURN ON THE SAME ROUTE.NB:THERE ARE PICK-UPS AND DROP-OFFS ALONG THE WAY.

2)

4)

6)

8)



GAZETTE

LGKZNG26-2018-OCT

REGION: ALL

1) **Application Number: APP0099756**

3) Applicant: ZM ZUMA ID NO. 6212245323089

Association: NOT AVAILABLE

Existing Licence Holder: NOT APPLICABLE

ID NO. NOT APPLICABLE

3838

Gazette Number: LGKZNG26-2018-OCT

Existing Licence Holder Address: NOT APPLICABLE

Applicant Address:

PO BOX 1314

ULUNDI

Type of application: NEW OPERATING LICENCE

Operating Licence Number: NOTAVAILABLE

9) Vehicle Type: OTHER

11) Region: ZULULAND

10) 1 X 15 (SEATED) + 0 (STANDING)

12.1 FROM KWADINDI AREA AT MAHLABATHINI TO NJOMELWANE AREA TO P700 MAIN ROAD THEN TURN RIGHT TO D1702 ROAD JOIN GRAVEL ROAD TO NJOMELWANE AREA TO PICK NEAR TO NJOMELWANE PRIMARY SCHOOL AND RETURN BACK TO NEXT TO MABASO STORE. FROM MABASO STORE PROCEED TO PICK UP AT SKOROKORWENI STATION, FROM SKOROKORWENI STATION PROCEED TO ENJININI STATION TO PICK THEN PROCEED WITH THAT ROAD TO JOIN P700 AGAIN THEN GO STRAIGHT AFTER 2-3 KILOMETERMS TURN LEFT BY GRAVEL ROAD NEXT TO THEMBALIHLE STORE AND GO STRAIGHT AND REACH ZILULWANE PRIMARY SCHOOL TO DROP OFF, AT 14H30 FROM ZILULWANE PRIMARY SCHOOL RETURN BACK USING THE SAME ROUTE.

CONTINUES ON PAGE 130 - PART 2



KwaZulu-Natal Province KwaZulu-Natal Province Isifundazwe saKwaZulu-Natali

Provincial Gazette • Provinsiale Koerant • Igazethi Yesifundazwe

(Registered at the post office as a newspaper) • (As 'n nuusblad by die poskantoor geregistreer) (Irejistiwee njengephephandaba eposihhovisi)

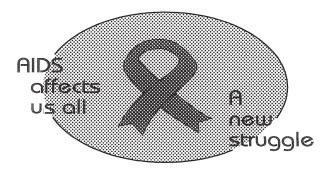
PIETERMARITZBURG

Vol. 12

1 NOVEMBER 2018 1 NOVEMBER 2018 1 KULWEZI 2018 No. 2016

PART 2 OF 4

We all have the power to prevent AIDS



Prevention is the cure

AIDS HEWUNE

0800 012 322

DEPARTMENT OF HEALTH

N.B. The Government Printing Works will not be held responsible for the quality of "Hard Copies" or "Electronic Files" submitted for publication purposes





2)

3)



GAZETTE

LGKZNG26-2018-OCT

REGION: ALL

1) Application Number: APP0099821

Applicant: JG NDABANDABA ID NO. 6104055288082 Association: NOT AVAILABLE 4) Applicant Address:

BOX 7510 ULUNDI 3838

5) Existing Licence Holder: NOT APPLICABLE

ID NO. NOT APPLICABLE

6) Existing Licence Holder Address:

NOT APPLICABLE

7) Type of application: NEW OPERATING LICENCE

8) Operating Licence Number: NOTAVAILABLE

Gazette Number: LGKZNG26-2018-OCT

9) Vehicle Type: OTHER 10) 1 X 0 (SEATED)

11) Region: ZULULAND

THE HAND

12.1 FROM A250 ISHISHI STREET AT ULUNDI TO PICK UP AT MABENDLANE THEN JOIN MABEDLANE MAIN ROAD DRIVE STRAIGHT TO JOIN INKOSI GUMEDE STREET AND CROSS THE SIZA BRIDGE, STRAIGHT ON TO JOIN THE PRINCESS MAGOGO STREET THEN TURN LEFT TO JOIN KING ZWELITHINI STREET TO DROP OFF AT MBHASOBHENI PRIMARY SCHOOL AND THEN TO DABULAMANZI PRIMARY SCHOOL THEN TO SECTION STRAIGHT ON STRAIGHT TO JOIN R56 ROAD THEN STRAIGHT TO MAHLABATHINI PRIMARY SCHOOL TO DROP OFF AND RETURN.



LGKZNG26-2018-OCT

REGION: ALL

1) Application Number: APP0101941

3) Applicant: UG GOVENDER ID NO. 6501285169083

Association: PHOENIX TAXI ASSOCIATION

2) Gazette Number: LGKZNG26-2018-OCT

4) Applicant Address:28 ACROPOLIS STREET

STANWOOD PHOENIX

KWA-ZULU NATAL

4001

5) Existing Licence Holder: NOT APPLICABLE

ID NO. NOT APPLICABLE

6) Existing Licence Holder Address:

NOT APPLICABLE

7) Type of application: NEW OPERATING LICENCE

9) Vehicle Type: MINIBUS

8) Operating Licence Number: 1257175

10) 1 X 13 (SEATED) + 0 (STANDING)

11) Region: GREATER NORTH

12.1 PHOENIX TO DURBAN

FROM PHOENIX TAXI RANK NO.86 IN PHOENIX PLAZA PICK UP PASSENGERS, LEFT TO PANDORA STREET PICK UP PASSENGERS, LEFT TO PARTHENON PICK UP PASSENGERS, RIGHT TOPHOENIX HIGHWAY PICK UP PASSENGERS, RIGHT TO R102, LEFT TO SIPHOSETHU ROAD, LEFT TO FLANDERS DRIVE, INTO M41, RIGHT INTO BRAMFISHER ROAD, LEFT TO SOLDIERS WAY LEFT TO DENNIS HURLEY STREET, LEFT TO INGCUCE STREET, LEFT TO A B XUMA STREET INTO RANK NO.79 IN DURBAN. RANK 39 IN DURBAN

FROM BRAMFISHER ROAD LEFT TO GREY STREET LEFT TO PRINCE EDWARD STREET TO RANK NO.39 IN DURBAN AND RETURN TO PHOENIX.

RANK 57 IN DURBAN

FROM JULIUS NYERERE AVENUE RIGHT TO MARKET ROAD RIGHT TO JOHANNES NKOSI STREET TO RANK 57 IN DURBAN AND RETURN TO PHOENIX.

RANK 250 IN DURBAN

FROM BRAMFISHER ROAD INTO DAVID WEBSTER STREET RIGHT TO JULIUS NYERERE AVENUE, RIGHT TO MARKET ROAD TAXI RANKNO.250 AND RETURN TO PHOENIX.

12.2 PHOENIX TO MT EDGECOMBE

FROM PHOENIX TAXI RANK NO.86 IN PHOENIX PLAZA PICK UP PASSENGERS LEFT TO PANDORA STREET PICK UP PASSENGERS LEFT TO PARTHENON PICK UP PASSENGERS RIGHT TO PHOENIX HIGHWAY PICK UP PASSENGERS RIGHT TO R102, LEFT TO SIPHOSETHU ROAD, LEFT TO FLANDERS DRIVE TO FLANDERS MALL IN MT. EDGECOMBE AND RETURN TO PHOENIX PLAZA TAXI RANK NO.86 IN PHOENIX PLAZA ON THE SAME ROUTE.

12.3 PHOENIX TO VERULAM

FROM PHOENIX PLAZA TAXI RANK NO.86 TOPHOENIX HIGHWAY PCIK UP PASSENGER, TO RANK NO.103 PICK UP PASSENGERS, RIGHT TO WHITEHOUSE PICK UP POINT, PICK UP PASSENGERS CONTINUE TO MT EDGECOMBE PICK UP POINT PICK UP PASSENGERS CONTINUE ON R103, LEFT TO M27 (JABU NGCOBO DRIVE) INTO IRELAND STREET VERULAM AND RETURN ON THE SAME ROUTE.

PHOENIX TO VERULAM (ALTERNATIVE ROUTE)

FROM PHOENIX TAXI RANK NO.86 PICK UP PASSENGERS LEFT TO PEGASUS STREET PICK UP PASSENGERS LEFT TO PHOENIX HIGHWAY PCIK UP PASSENGERS RIGHT TO INDUSTRIAL PARK PICK UP PASSENGERS, RIGHT TO FERNHAM DRIVE PICK UP PASSENGERS, LEFT TO LENHAM DRIVE PICK UP PASSENGERS, LEFT TO JG CHAMPION DRIVE PICK UP PASSENGERS, LEFT TO R102 (GOPALAL HURBANS) RIGHT TO M27, LEFT RO IRELNAD STREET TAXI RANK IN VERULAM.

RETURN ROUTE

FROM IRELAND STREET TAXI RANK IN VERULAM, INTO M27 (JABU NGCOBO) RIGHT TO OLD MAIN ROAD, RIGHT TO PHOENIX PLAZA TAXI RANK IN PHOENIX PLAZA.



LGKZNG26-2018-OCT

REGION: ALL

12.4 UNIT 17, 18, 19, 20, 21 AND 22

FROM PHOENIX TAXI RANK NO.86 IN PHOENIX PLAZA, PICK UP PASSENGERS, LEFT TO PARTHENON PICK UP PASSENGERS, RIGHT TO PHOENIX HIGHWAY PICK UP PASSENGERS, LEFT TO STANMORE DRIVE PICK UP PASSENGERS, LEFT TO GROVE END DRIVE PICK UP PASSENGERS, LEFT TO RUDMORE DRIVE PICK UP PASSENGERS, LEFT TO FORESTHAVEN DRIVE PICK UP PASSENGERS, RIGHT TO VIEWHAVEN DRIVE PICK UP PASSENGERS, LEFT TO JG CHAMPION PICK UP PASSENGERS, LEFT TO CANEHAVEN DRIVE PICK UP PASSENGERS, LEFT TO FOREST HAVEN DRIVE PICK UP PASSENGERS, LEFT TO CANEHAVEN DRIVE PICK UP PASSENGERS, LEFT TO FOREST HAVEN DRIVE PICK UP PASSENGERS, RIGHT TO HANNAFORD DRIVE PICK UP PASSENGERS, RIGHT TO PHOENIX HIGHWAY, PICK UP PASSENGERS, LEFT TO LONGCROFT, RIGHT TO PANDORA ROAD TO PHOENIX TAXI RANK IN PHOENIX PLAZA

- TERRANCE MANOR ROUTE UNTI 15, 19, 20, 23 AND 24 12.5
 - FROM PHOENIX PLAZA RANK NO.86 PICK UP PASSENGERS, RIGHT TO PANDORA ROAD PICK UP PASSENGERS RIGHT TO PHARTHENON STREET PICK UP PASSENGERS RIGHT TO CHARTFORD DRIVE PCICK UP PASSENGERS, RIGHT TO CHARTFORD DRIVE PICK UP PASSENGERS, LEFT TO SUNFORD DRIVE PICK UP PASSENGERS, RIGHT TO ALLENFORD DRIVE PICK UP PASSENGERS, LEFT TO DIPSIDE ROAD PICK UP PASSENGERS, LEFT TO HANNAFORD DRIVE PICK UP PASSENGERS, LEFT TO CANEHAVEN DRIVE PICK UP PASSENGERS, INTO BROOKDALE DRIVE PICKUP PASSENGERS, LEFT TO CARDHAM DRIVE AND RETURN ON CARDHAM DRIVE TO JOIN CRESTBROOK DRIVE, LEFT TO PALMVIEW DRIVE PICK UP PASSENGERS LEFT TO TENANCE PARK DRIVE PICK UP PASSENGERS, RIGHT TO CENTRAL PARK DRIVE PICKUP PASSENGERS, RIGHT TOPALMVIEW DRIVE PICKUP PASSENGERS, RIGHT TO CRESTBROOK DRIVE PICK UP PASSENGERS, LEFT TO BROOKDALE DRIVE PICK UP PASSENGERS TO CANEHAVEN DRIVE PICK UP PASSENGERS, RIGHT TO HANNAFORD DRIVE PICK UP PASSENGERS. RIGHT TO PHOENIX HIGHWAY. PICK UP PASSENGERS. LEFT TO LONGCROFT. RIGHT TO PANDORA STREET TO PHOENIX TAXI RANK NO.86 IN PHOENIX PLAZA.
- 12.6 PALM VIEW ROUTE INNER CIRCLE UNIT 20, 21, 23 AND 25

FROM PHOENIX PLAZA TAXI RANK NO.86 LEFT TO PERGUSUS ROAD PICK UP PASSENGERS, RIGHT TO PHOENIX HIGHWAY PICK UP PASSENGERS, LEFT TO HANNAFORD DRIVE PICK UP PASSENGERS, RIGHT TO CANEHAVEN DRIVE PICK UP PASSENGERS, RIGHT TO JG CHAMPION DRIVE PICK UP PASSENGERS, LEFT TO PALMVIEW DRIVE PICK UP PASSENGERS, RIGHT TO TRENANCE PARK DRIVE PICK UP PASSENGERS, LEFT TO CENTRAL PARK DRIVE PICK UP PASSENGERS LEFT TO PALMVIEW DRIVE PICK UP PASSENGERS RIGHT TO JG CHAMPION DRIVE PICK UP PASSENGERS, LEFT TO CANEHAVEN DRIVE PICK UP PASSENGERS, LEFT TO HANNAFORD DRIVE PICK UP PASSENGERS RIGHT TO PHOENIX HIGHWAY PICK UP PASSENGERS, LEFT TO LONGCROFT, RIGHT TO PANDORA ROAD TO PHOENIX TAXI RANK NO.86 IN PHOENIX PLAZA.

- 12.7
- INNER CIRCLE UNTI 13, 14, 15 AND 16 FROM PHOENIX PLAZA TAXI RANK NO.86, RIGHT TO PANDORA STREET PICK UP PASSENGERS, RIGHT TO PHATHEON STREET PICK UP PASSENGERS, RIGHT TO J G CHAMPION DRIVE PICK UP PASSENGERS. RIGHT TO BRAISFORD AVENUE PICK UP PASSENGERS INTO TATFORD AVENUE PICK UP PASSENGERS, LEFT TO RUEFORD AVENUE PICK UP PASSENGERS, LEFT TO SUNFORD AVENUE PIC UP PASSENGERS, RIGHT TO LENHAM DRIVE PICK UP PASSENGERS, LEFT TO NORTHCROFT AVENUE PICK UP PASSENGERS LEFT TO AVELEN CRESCENT PICK UP PASSENGERS RIGHT TO NEDLEN ROAD PICK UP PASSENGERS, RIGHT TO ESLEEN CRESCENT PICK UP PASSENGERS LEFT TO NORTHCROFT DRIVE PICK UP PASSENGERS. LEFT TO ESLEEN CRESCENT PICK UP PASSENGERS RIGHT TO RUFFLEEN ROAD PICK UP PASSENGERS RIGHT TO LENHAM DRIVE PICK UP PASSENGERS, LEFT TO WESTHAM DRIVE, PICK UP PASSENGERS RIGHT TO HEXHAM ROAD, PICK UP PASSENGERS, LEFT TO IVERHAM ROAD, PICK UP PASSENGERS RIGHT TO CHIPPENHAM ROAD PICK UP PASSENGERS RIGHT TO WESTHAM ROAD PICK UP PASSENGERS AND TURN BACK AT KWAMAMBA STORES ON WESTHAM ROAD, PICK UP PASSENGERS LEFT TO HEXHAM ROAD, PICK UP PASSENGERS LEFT TO BROOKSFERN ROAD, PICK UP PASSENGERS RIGH TO TOTTENHAM PLACE, PICK UP PASSENGERS LEFT TO HEXHAM, LEFT TO TWICKENHAM PLACE PICK UP PASSENGERS LEFT TO HEXAM, LEFT TO WESTHAM ROAD PICK UP PASSENGERS, LEFT TO LENHAM PICK UP PASSENGERS RIGHT TO JG CHAMPION DRIVE PICK UP PASSENGERS LEFT TO PHOENIX HIGHWAY RIGHT TO PHATHEON INTO PHOENIX PLAZA TAXI RANK NO.86.



LGKZNG26-2018-OCT

REGION: ALL

INNER CIRCLE UNIT 1, 2, 3, 4, 5, 6, 7, 8, 9, 10, 11, 12 AND 13
FROM PHOENIX TAXI RANK NO. 86 TO PANDORA ROAD, RIGHT TO LONGCROFT PICK UP PASSENGERS, RIGHT TO LONGBURY DRIVE PICK UP PASSENGERS, INTO LENHAM DRIVE PICK UP PASSENGERS, LEFT TO WHETSTONE DRIVE, PICK UP PASSENGERS, LEFT TO BROOKSTONE DRIVE PICK UP PASSENGERS AND RETURN AT THE CLINIC, PICK UP PASSENGERS, LEFT TO FERNHAM DRIVE PICK UP PASSENGERS, LEFT TO PHOENIX INDUTRIAL PARK PICK UP PASSENGERS RIGHT TO PHOENIX HIGHWAY PICK UP PASSENGERS LEFT TO CLAYFIELD DRIVE PICK UP PASSENGERS, LEFT TO CRANBROOK DRIVE PICK UP PASSENGERS, RIGHT TO ROCKFORD DRIVE, LEFT TO REDBURY DRIVE, LEFT TO RUSTON PLACE PICK UP PASSENGERS, LEFT TO PHOENIX HIGHWAY PICK UP PASSENGERS,

RIGHT TO R103 INTO WHITE HOUSE AND RETURN ON THE SAME ROUTE.

12.9 INNER CIRCLE UNIT 1, 2, 3, 4, 7 AND 8

FROM PHOEMIX TAXI RANK NO.86, LEFT TO LONGCROFT PICK UP PASSENGERS, RIGHT TO PHOENIX HIGHWAY PICK UP PASSENGERS, RIGHT TO RIDGECRORT DRIVE PICK UP PASSENGERS, RIGHT TO LONGBURRY DRIVE PICK UP PASSENGERS, LEFT TO CROFTBURY DRIVE PICK UP PASSENGERS, LEFT TO EASTBURY DRIVE PICK UP PASSENGERS, RIGHT TO WHITE HOUSE SHOPPING CENTRE. FROM WHITE HOUSE SHOPPING CENTRE INTO R103 LEFT INTO PHOENIX HIGHWAY, LEFT TO GREENBURY DRIVE, LEFT TO DALEVIEW DRIVE, LEFT TO STONEBRIDGE DRIVE, LEFT TO RISEGATE DRIVE, LEFT TO STONEBRIDGE DRIVE, LEFT TO TOWER ROAD, LEFT TO CARDINAL ROAD, RIGHT TO STONEBRIDGE DRIVE, LEFT TO ACARA STREET, LEFT TO STONEBRIDGE DRIVE, LEFT TO PHOENIX HIGHWAY, RIGHT TO PANDORA INTO PHOENIX PLAZA TAXI RANK NO.86.

PHOENIX INNER CIRCLE ROUTE UNIT 1 – UNIT 13
FROM PHOENIX TAXI RANK NO.86 INTO PANDORA ROAD, PICK UP PASSENGERS, LEFT TO LONGCROFT ROAD, PICK UP PASSENGERS, RIGHT TO PHOENIX HIGHWAY, PICK UP PASSENGERS, RIGHT TO LONG BURY, PICK UP PASSENGERS, CROSS PHOENIX HIGHWAY TO LENHAM DRIVE PICK UP PASSENGERS, LEFT TO FERNHAM DRIE, PICK UP PASSENGERS INTO INDUSTRIAL PARK DRIVE PICK UP PASSENGERS LEFT TO HUNSLET DRIVE PICK UP PASSENGERS, RIGHT TO ABERDARE DRIVE PICK UP PASSENGERS RIGHT TO PHOENIX HIGHWAY, PICK UP PASSENGERS TO HILLHEAD DRIVE RIGHT TO WHITE HOUSE AND RETURN TO PHOENIX ON THE SAME ROUTE.



LGKZNG26-2018-OCT

REGION: ALL

1) Application Number: APP0102606

 Applicant: RJ MAHLABA ID NO. 4310150233087

Association: MPUMALANGA AND DISTRICT TAXI

ASSOCIATION

5) Existing Licence Holder: TP MAHLABA

ID NO. 7010035498080

2) Gazette Number: LGKZNG26-2018-OCT

4) Applicant Address:
B138 HLOPHE RD, MPUMALANGA TOWN SHIP
HAMMARSDALE

Operating Licence Number: LKNKZN0116015

3700

6) Existing Licence Holder Address:

P.O BOX 221 SWEETHOME FARM KWAZULU-NATAL KWA-ZULU NATAL

3740

7) Type of application: DECEASED TRANSFER AND NEW 8)

OPERATING LICENCE

9) Vehicle Type: MINIBUS 10) 1 X 13 (SEATED) + 0 (STANDING)

11) Region: DURBAN WEST

12.1 ROUTE 1.

MPUMALANGA - PIETERMARITZBURG (via Church Street)

Inbound

From Mpumalanga, P385, N3, N3/P338 (Umlaas Road) Interchange, N3, Market Road Interchanger, N3, Bhambatha (Greytown), Church, Masukwana (East), Boom Street to Boom / Retief Taxi Terminal (KPC0013)

Outbound

From Boom / Taxi Terminal (KPC0013), Boom Street, Masukwana Street (East), Echo Road, Orthmann, N3, N3/P338 (Umlaas Road), Interchange, N3, P385

ALTERNATIVE - Inbound

(A)

P385, N3, P418, Church Street, VR Plank Square (Camperdown Taxi Rank – KPX0021, VR Plank Square, Shepstone, Bishop, P418, N3 / P338 (Umlaas Road) Interchange, N3, Market Road Interchange, N3, Bhambatha (Greytown), Church Street, Masukwana (East), Boom

(B)

P385, N3, P418, Church Street, VR Plank Square (Camperdown Taxi Rank – KPX 0021), VR Plank Square, Shepstone, Bishop, P418, N3 / P338 (Umlaas Road), Interchange, N3, Market Road Interchange, N3, Armitage, Chatterton, Boshoff, Boom Street, Retief Street, Pietermaritz Street, Pine Street, Boom Street

ALTERNATIVE - Outbound

(A)

Boom Street, Masukwana (East), Echo, Orthmann, N3, N3 / P338 (Umlaas Road) Interchange, P418, Church Street, VR Plank Square, Shepstone, Bishop, P418, N3, P385

RESTRICTIONS

Along Market Road, off-ramp to Market Road, on-ramp, only offloading of passengers is permitted. The loading of passengers along this section of the route is not permitted



LGKZNG26-2018-OCT

REGION: ALL

12.2 ROUTE 2.

MPUMALANGA – CAMPERDOWN

Inbound: Forward

From: Mpumalanga Route: P385, N3, P418, Church Street, VR Plank Square

To: Camperdown Taxi Rank – Adjacent to Camperdown Station (KPC 0021)

Outbound: Return
From: Camperdown Taxi Rank – Adjacent to Camperdown Station (KPC0021)
Route: VR Plank Square, Shepstone, Bishop, P418, N3, P385

To: Mpumalanga



LGKZNG26-2018-OCT

REGION: ALL

1) Application Number: APP0102898

 Applicant: SM MBUNGE ID NO. 8312115777089

Association: UMZIMKULU UNCEDO SERVICE TAXI

ASSOCIATION

5) Existing Licence Holder: MG MBUNGE

ID NO. 4804215603086

2) Gazette Number: LGKZNG26-2018-OCT

4) Applicant Address: P O BOX 569 KOKSTAD

4700

6) Existing Licence Holder Address:

P O BOX 569 KOKSTAD

4700

7) Type of application: DECEASED TRANSFER AND NEW

OPERATING LICENCE AND CONVERSION

9) Vehicle Type: MINIBUS

10) 1 X 21 (SEATED) + 0 (STANDING)

8)

Operating Licence Number: 1304050

11) Region: SISONKE

12.1 UMZIMKHHULU TO CARLETONVILLE.

FROM UMZIMKHULU TAXI RANK TURN LEFT AND JOIN R56 PASS IXOPO, RICHMOND, PIETERMARITZBURG, JOIN N3 PASS MOOI RIVER, HARRISMITH, WARDEN, TOLL PLAZA PROCEED AND TURN LEFT JOIN R54 PROCEED AND TURN RIGHT JOIN R28 PROCEED AND CROSS N12 PROCEED TURN RIGHT TO BEKKESDAL TAXI RANK (DROP OFFS) AND RETURN TO R28 AND RETURN LEFT PROCEED AND TURN RIGHT AND JOIN N12 PROCEED AND PASS LIBANON MINE PROCEED AND TURN RIGHT JOIN NEW ROAD AND TURN LEFT TO ONYX STREET TO CARLETONVILLE TAXI RANK AND BACK ON THE SAME ROUTE.

12.2 UMZIMKHULU TO SEKALANI.

FROM UMZIMKHULU TAXI RANK TURN RIGHT JOIN P416 (R56) PROCEED AND PASS CLYDESDALE PROCEED AND PASS ETEMBI AND PASS IBISI PROCEED AND PASS RIETVLEI PROCEED AND PASS MAGLELA (MABER) PROCEED AND PASS INGELI FOREST MOTEL PROCEED AND TURN RIOGHT JOIN P750 PROCEED LANGEWANGHT OFFICES PROCEED AND PASS KWAFILE LOCATION PROCEED AND PASS REEDSDALE LOCATION PROCEED AND PASS KWAMADLATHU FARM PROCEED AND PASS NCAMBLE LOCATION TO UMZIMKHULU SEKALANI TAXI RANK (ON THE RIGHT) AND RETURN ON THE SAME ROUTE.NB.THERE ARE PICK UPS AND DROPOFFS ALONG THE WAY.

- 12.3 FROM:UMZIMKULU TO PRETORIA. FROM UMZIMKULU TAXI RANK TURN LEFT JOIN R56 PASS IXOPO PROCEED AND PASS RICHMOND PASS THORNVILLE PROCEED AND JOIN ALEXANDER ROAD PROCEED AND TURN LEFT JOIN CHIEF ALBERT LUTHULI STREET PROCEED AND JOIN HOWICK ROAD JOIN N3 PROCEED AND PASS VENREENEN PROCEED AND PASS MENTROSE PASS HARISMITH PROCEED AND PASS WARDEN AND PASS VILLIERS TOLL PLAZA PROCEED AND PASS DEHOEK TOLL PLAZA, HEIDELBURG PROCEED AND TURN LEFT JOIN 89 BARRY MARITZ STREET TO VOSLORUS TAXI RANK RETURN LEFT JOIN N3 PROCEED AND PASS M2 PROCEED ON N3 TURN LEFT JOIN N1 PROCEED AND TURN RIGHT JOIN N4 TURN LEFT JOIN OFF RAMP (SIMONVANMODELO ROAD PROCEED AND TURN RIGHT TO DANABOOM TAXI RANK AND RETURN ON THE SAME ROAD.
- 12.4 FROM:UMZIMKULU TO JOHANNESBURG: FROM UMZIMKULU TAXI RANK TURN LEFT JOIN R56 PASS IXOPO PROCEED AND RICHMOND PROCEED AND JOIN ALEXANDER ROAD TURN LEFT AND JOIN CHIEF ALBERT LUTHULI STREET PROCEED JOIN HOWICK ROAD JOIN N3 PROCEED JOIN HOWICK ROAD JOIN N3 PROCEED AND PASS HOWICK, MOOI RIVER PROCEED AND PASS TUGELA PLAZA PROCEED AND PASS VAN RENEEN PROCEED AND PASS MENTROSE PROCEED JOIN N5 TURN RIGHT TO HARRISMITH TAXI RANK, THERE ARE DROP-OFFS PROCEED JOIN N3 TO WARDEN PROCEED AND PASS VILLIERS TOLL PLAZA PROCEED AND PASS HILDELBURG PROCEED AND TURN LEFT TO VOLSRORUS TAXI RANK THERE ARE DROP-OFFS AND JOIN N3 PROCEED AND TURN LEFT JOIN M2 TURN LEFT TO CITYDEEP. THERE ARE DROP-OFFS PROCEED JOIN HARROW ROAD THROUGH COMMISIONER STREET PROCEED AND TURN RIGHT JOIN RISSIK STREET PROCEED TURN RIGHT JOIN DEVILLIERS STREET, TRUMPH STREET TURN RIGHT TO (WEST GATE) SELBY, MARTIN STREET. THERE ARE DROP-OFFS PROCEED AND TURN LEFT JOIN RISSIK STREET PROCEED AND JOIN BREE STREET THERE ARE DROP-OFFS PROCEED TURN LEFT JOIN RISSIK STREET PROCEED TURN RIGHT JOIN DEVILLIERS STREET TURN LEFT JOIN WANDERERS STREET PROCEED AND TURN LEFT TO JOHANNESBURG PARK CITY TAXI RANK AND RETURN ON THE SAME ROUTE.



LGKZNG26-2018-OCT

REGION: ALL

| | REGION: ALL |
|-------|--|
| 12.5 | FROM:UMZIMKULU TO SEBOKENG(VEREENIGING):FROM UMZIMKULU TAXI RANK TURN LEFT JOIN R56 PASS IXOPO PROCEED AND PASS RICHMOND PROCEED AND PASS ALEXANDER ROAD TURN LEFT JOIN CHIEF ALBERT LUTHULI STREET PROCEED AND JOIN HOWICK ROAD JOIN N3 PROCEED PASS HOWICK,MOOI RIVER PROCEED AND PASS TUGELA PLAZA PROCEED AND PASS MENTROSE AND PASS HARRISMITH,WARDEN PROCEED AND PASS VILLIERS TOLL PLAZA,VILLIERS TURN LEFT JOIN R54 PROCEED AND PASS THREE RIVER,PROCEED TURN RIGHT JOIN R28 AND TURN RIGHT TO SEBOKENG(VEREENINGING TAXI RANK AND RETURN ON THE SAME ROUTE. |
| 12.6 | FROM UMZIMKULU TO DESTINATION: HARDING FROM UMZIMKULU TAXI RANK TURN RIGHT JOIN R56 PROCEED AND PASS CLYDESDALE PROCEED AND PASS IBISI TOWNSHIP PROCEED AND PASS RIETVLEI SECONDARY SENIOR SECONDARY SCHOOL PROCEED AND TURN RIGHT TO RIETVLEI TAXI RANK AND HOSPITAL THERE ARE DROP-OFF AND PICK-UPS RETURN BACK AND TURN RIGHT JOIN R56 PROCEED ABND TURN LEFT AT MAGALELA JOIN N2 DROP -OFF AND PICK-UPS PROCEED AND TURN RIGHT JOIN MARCHISON STREET AND CROSS MASGRAVE STREET PROCEED AND TURN LEFT JOIN FIELD STREET TO HARDING TAXI RANK AND RETURN ON THE SAME ROUTE. |
| 12.7 | FROM UMZIMKULU TAXI RANK TURN RIGHT JOIN R576 PROCEED PASS CLYDSDALE J.S.S. PROCEED AND PASS IBISI/ SHIP PROCEED AND PASS RIETVLEI LOCATION PROCEED AND PASS NGQUMARHENI JUCTION PROCEED AND TURN RIGHT JOIN R56, PASS WIMPY PROCEED AND JOIN HOPE STREET TURN RIGHT JOIN DOWER STREET TO KOKSTAD TAXI RANK AND RETURN ON THE SAME ROUTE. |
| 12.8 | FROM UMZIMKULU TAXI RANK TURN RIGHT JOIN R576 PROCEED AND PASS CLYDSDALE J.S.S. PROCEED AND PASS IBISI/SHIP PROCEED PASS RIETVLEI LOCATION PROCEED AND PASS, NGQUMARHENI JUNCTION PROCEED AND TURN RIGHT JOIN R56, PASS WIMPY PROCEED AND JOIN HOPE STREET PROCEED TURN RIGHT JOIN DOWER STREET TO KOKSTAD TAXI RANK AND RETURN ON THE SAME ROUTE. |
| 12.9 | FROM: UMZIMKULU TO DESTINATION: MATATIELE FROM UMZIMKULU TAXI RANK TURN RIGHT JOIN R56 PASS CLYDESDALE PROCEED AND PASS IBISI TOWNSHIP, RIETVLEI LOCATION PROCEED AND TURN RIGHT JOIN R56 PASS WIMPY, PROCEED JOIN HOPE STREET PROCEED AND TURN LEFT JOIN R56 PASS CEDAVILLE PROCEED AND TURN RIGHT JOIN MARKET STREET TO MATATIELE TAXI RANK AND RETURN ON THE SAME ROUTE. |
| 12.10 | FROM UMZIMKHULU TAXI RANK TURN LEFT JOIN R56 PASS IXOPO PROCEED AND PASS RICHMOND PROCEED AND PASS THORNVILLE PROCEED AND JOIN ALEXANDER PROCEED TURN LEFT JOIN CHIEF ALBERT STREET PROCEED TURN RIGHT JOIN LANGALIBALELE STREET PROCEED TURN LEFT JOIN BOSCHOF TURN LEFT TO SHOPRITE PIETERMARITZBURG TAXI RANK AND RETURN ON THE SAME ROUTE. |
| 12.11 | UMZIMKHULU TO DURBAN UMZIMKHULU TAXI RANK TURN LEFT JOIN R56 PROCEED PASS IXOPO PASS RICHMOND PROCEED AND TURN RIGHT JOIN UMLAAS ROAD AND JOIN N3 PASS CAMPERDOWN PASS MARIAN HILL TOLL PLAZA PROCEED AND TURN LEFT TO M1 RICHMOND ROAD OFF RAMP TURN LEFT TO RICHMOND ROAD PROCEED JOIN M31 OLD MAIN ROAD (DROP OFF) AND PROCEED AND TURN RIGHT TO CROMPTON ROAD TURN LEFT TO M13 PROCEED AND TURN RIGHT TO BEREA ROAD JOIN WEST STREET AND TURN LEFT TO BROOK ROAD AND TURN TO DURBAN THEATRE LANE TAXI RANK. PINETOWN ALTERNATIVE ROUTE:FROM UMZIMKULU TAXI RANK TURN RIGHT JOIN R56 PASS IXOPO,PASS RICHMOND TURN RIGHT TO UMLAAS ROAD JOIN N3 TAKE M13 OFF RAMP PROCEED ON M13 TURN LEFT TO M31 OLD MAIN ROAD (DROP OFF PROCEED AND TURN RIGHT TO CROMPTON TURN LEFT TO M13 JOIN N3 PROCEED TURN RIGHT TO BEREA ROAD JOIN WEST STREET AND TURN LEFT TO BROOK ROAD AND TURN RIGHT TO DURBAN THEATRE LANE TAXI RANK. |
| | RETURN ROUTE:FROM THEATRE LANE TAXI RANK JOIN WEST STREET TURN LEFT TO RUSSELL STREET TURN LEFT TO PINE STREET JOIN N3 PASS MARIAN HILL,PASS CAMPER DOWN TURN LEFT TO UMLAAS ROAD TURN LEFT TO R56 PASS RICHMOND PASS IXOPO PROCEED TURN RIGHT TO UMZIMKHULU TAXI RANK. |
| 12.12 | FROM UMZIMKULU TAXI RANK TURN RIGHT JOIN R56 PASS CLYDESDALE LOCATION PROCEED AND PASS IBISI LOCATION PROCEED AND PASS RIETVLEI LOCATION AND HOSPITAL PROCEED AND TURN LEFT JOIN N2 PASS MT. AYLIFF PASS MT. FRERE. THERE ARE DROP OFFS, PASS QUMBU. THERE ARE DROP OFFS PROCEED AND PASS TSOLO BRANCH PROCEED PASS NORTH CREST CROSS UMTATA BRIDGE PROCEED AND TURN RIGHT. JOIN EAGLE STREET TO UMTATA MAIN TAXI RANK AND RETURN ON THE SAME ROUTE. |



LGKZNG26-2018-

- OCT **REGION: ALL** 12.13 FROM UMZIMKHULU TAXI RANK TURN RIGHT JOIN R56 PROCEED AND PASS CLYDESDALE PASS MABHOLIDI BRANCH AND THERE ARE DROP-OFFS & PICK-UPS PASS STRAL HOEK BRANCH (DROP-OFF & PICK-UPS) PROCEED TO ELUTHUMENI THERE ARE (DROP-OFFS & PICK UPS) PROCESS TO KWAZULU AND SLOVAS (DROP-OFFS & PICK-UPS) PROCESS TO DUZE & S.DAMOYI THERE ARE (DROP-OFFS & PICK-UPS) PROCEED AND CROSS MATUGULU BRIDGE, TO MLOZANA (DROP-OFFS & PICK-UPS) PROCEED AND CROSS IBISI LOCATION TO ESIMPINTSHWENI & ESIHLAHLENI (DROP-OFFS & PICK-UPS) PROCEED & CROSS ELUCINGWENI BRIDGE TO KOKSHILL STOP (DROP-OFF & PICKUPS) PROCEED TO KWANKOSI STOP (DROP-OFF & PICKUPS) PROCEED TO KWANKOSI STOP (DROP-OFFS & PICK-UPS) PROCESS & PASS GRAVE YARD TO PHOLAPAKI & MAHOBE BRANCH (DROP-OFFS & PICK-UPS) PROCESS AND PASS KWANOBILA SCHOOL & RIETVLEI J.S.S. PROCEED AND CROSS DONKERHOEK BRIDGE & PASS BRIDGE PASS ERHAWUKA BRANCH TURN RIGHT TAXI RANK AND RETURN ON THE SAME ROUTE. 12.14 FROM UMZIMKHULU TAXI RANK TURN LEFT JOIN R56 PROCEED AND PASS CARISBROOK STATION PROCEED AND PASS AND HOPEWELL BRANCH AND TURN LEFT JOIN MARGARET STREET PASS IXOPO HIGH SCHOOL PROCEED AND PASS KFC AND TURN RIGHT TO IXOPO TAXI RANK AND RETURN ONTHE ROUTE. N.B:THERE ARE PICK-UPS AND DROP-OFFS ALONG THE WAY. 12.15 FROM UMZIMKULU TAXI RANK TURN LEFT JOIN PROCEED PASS IXOPO PROCEED PASS RICHMOND PROCEED AND PASS UMLAAS ROAD THORNVILLE PROCEED AND JOIN ALEXANDER ROAD TURN LEFT, JOIN CHIEF ALBERT LUTHULI STREET PROCEED AND JOIN HOWICK ROAD JOIN N3 PROCEED HOWICK, MOOI RIVER PASS TUGELA TOLL PLAZA PROCEED AND PASS VAN RENEEN, PASS MENTROSE JOIN N5, PASS HARRISMITH PROCEED AND PASS KERSTEL,BETHLEHEM, TURN RIGHT JOIN R76 PASS LINDLEY PROCEED PASS KRONSTAD, VILJOESKROON PROCEED JOIN R30 TURN RIGHT JOIN MULTON STREET TURN TO ORKENEY TAXI RANK AND RETURN ON THE SAME ROUTE. FROM UMZIMKHULU TO RUSTENBURG, FROM UMZIMKHULU TAXI RANK TURN LEFT JOIN R56 PASS 12.16 IXOPO PROCEED PASS RICHMOND PROCEED AND PASS THORNVILLE AND JOIN ALEXANDER ROAD PROCEED AND TURN LEFT JOIN CHIEF ALBERT LUTHULI STREET PROCEED AND JOIN HICK ROAD JOIN N3 PROCEED AND PASS HICK, MOOIRIVER PROCEED AND PASS TUGELA TOLL PLAZA PROCEED AND PASS VAN REENEN AND PASS MONTROSE PROCEED AND PASS HARRISMITH TAXI RANK PROCEED AND JOIN N3 PASS WARDEN PROCEED AND PASS VILLIERS TOLL PLAZA PROCEED AND PASS HEIDELBERG TURN LEFT JOIN 89 BARRYMARITZ ROAD TO VOSLOORUS TAXI RANK TURN BACK AND JOIN N3 PASS M2 PASS OLIVER TAMBO AIRPORT BRANCH TURN LEFT JOIN R564 AND TURN RIGHT JOIN R511 PROCEED AND PASS HARETBEESPOORT AND PROCEED AND TURN LEFT JOIN R27 PASS MOOINOOI PROCEED PASS MARIKANA JOIN THABO MBEKI STREET TURN RIGHT JOIN MALAN STREET TO RUSTENBURG TAXI RANK AND RETURN ON THE SAME ROUTE
- 12.17 FROM:UMZIMKULU TO WELKOM :FROM UMZIMKULU TAXI RANK TURN LEFT JOIN R56 PROCEED AND PASS UMLAAS ROAD AND THORNVILLE PROCEED AND JOIN ALEXANDER ROAD TURN LEFT JOIN CHIEF ALBERT LUTHULI STREET AND JOIN HOWICK ROAD JOIN N3 PROCEED AND PASS HOWICJK, MOOI RIVER PASS TUGELA TOLL PLAZA PROCEED AND PASS VANREEN PASS MENTROSE PROCEED AND JOIN N5 PASS HARRISMITH PROCEED AND PASS KERKTEL, BETHLEHEM SENEGAL TURN RIGHT JOIN R70 PAS VENTERBURG PROCEED AND PASS VIRGINIA PROCEED AND TURN RIGHT JOIN R30 PROCEED AND TURN RIGHT TO WELKOM MOTUSI TAXI RANK AND RETURN ON THE SAME ROUTE.
- FROM:UMZIMKULU TO STANDERTON (SECUNDA) 12.18 FROM UMZIMKULU TAXI RANK LEFT JOIN R56 PASS IXOPO PROCEED AND PASS RICHMOND PROCEED AND UMLAZI ROAD, THORNVILLE PROCEED AND JOIN ALEXANDER ROAD TURN LEFT JOIN CHIEF ALBERT STREET PROCEED AND JOIN HOWICK ROAD JOIN N3 PASS HOWICK MOOI RIVER PROCEED AND PASS HARRISMITH, WARDEN PROCEED TURN LEFT JOIN R103 PROCEED TURN RIGHT JOIN R34 PASS VREDE STANDERTON AND JOIN R546 PROCEED AND PASS CHARLICILIES PROCEED AND TURN LEFT JOIN NXIMENI STREET PROCEED AND TURN RIGHT TO MBALENTLE TAXI RANK (BLUE TAXI RANK) AND RETURN ON THE SAME ROUTE.
- 12.19 FROM UMZIMKULU TAXI RANK TURN LEFT JOIN R56 PASS IXOPO PROCEED AND PASS RICHMOND PROCEED AND PASS THORNVILLE PROCEED AND JOIN ALEXANDER ROAD PROCEED TURN LEFT JOIN CHIEF ALBERT LUTHULI STREET PROCEED JOIN HOWICK ROAD JOIN N3 PASS MOOI RIVER PROCEED PASS TUGELA PLAZA, VAN REENEN MONTROSE PROCEED PASS HARRISMITH, WARDEN PROCEED TURN LEFT JOIN R103 PROCEED RIGHT JOIN R34 PASS VREDE JOIN R546 TO STANDERTON PROCEED AND PASS CHARLICITIES PROCEED TO KINROSS PROCEED PASS KRIEL PROCEED AND PASS TOTAL GARAGE TURN RIGHT TO VAN DYK TAXI RANK AND RETURN ON THE SAME ROUTE.



LGKZNG26-2018-OCT

REGION: ALL

- 12.20 FROM UMZIMKHULU RIVERSIDE TAXI RANK PASS CREIGHTON JOIN R612 TURN LEFT PROCEED DONNYBROOK TURN RIGHT JOIN R617 PASS BULWER PROCEED TURN LEFT JOIN N3 PASS MOOI RIVER PASS TUGELA TOLL PLAZA PROCEED PASS VAN RENEEN, MONTROSE HARRISMITH, WARDEN, VILLIERS PLAZA PROCEED AND PASS GROOTVLEI PROCEED AND PASS DE HOEK TOLL PLAZA HEIDELBERG TURN LEFT TO VOLSOORUS TAXI RANK. THERE ARE DROP-OFFS PROCEED AND JOIN N3 PROCEED AND TURN LEFT JOIN M2 TURN LEFT TO CITY DEEP. THERE ARE DROP-OFFS PROCEED JOIN HARROW ROAD THROUGH COMMISSIONER STREET PROCEED AND TURN RIGHT JOIN RISSIK STREET PROCEED TURN RIGHT JOIN DE VILLIERS STREET, TRUMP STREET TURN RIGHT TO (WEST GATE) SELBY, MARTIN STREET. THERE ARE DROP-OFFS PROCEED AND TURN LEFT JOIN MTEMI PILISO STREET PROCEED AND JOIN BREE STREET. THERE ARE DROP-OFFS PROCEED TURN LEFT JOIN WANDERERS STREET PROCEED AND TURN LEFT TO JOHANNESBURG PARK CITY RANK.
- 12.21 DEPART FROM RIVERSIDE TO DESTINATION HARDING FROM UMZIMKULU (RIVERSIDE) TAXI RANK PROCEED AND PASS NYANISWENI LOCATION CROSS RAILWAY LINE PROCEED AND PASS SIDIKIDENI LOCATION, PROCEED AND PASS EGITON LOCATION, PROCEED AND PASS NTSIKENI PROCEED MALENGE BRIDGE PROCEED AND PASS BAWINILE STORE PROCEED AND PASS BHISHOBHI TRIBAL AUTHORITY PROCEED AND PASS ZAMA STORE AND CROSS MARHEWINI BRIDGE PROCEED AND PASS NOMARHANJANA LOCATION PROCEED AND PASS MAKANGALA LOCATION, DONTSU MLENZANA PROCEED TURN LEFT TO SINGISI FOREST PRODUCT PASS MPHURHU PLANTATION, NGUNJINI, NJUNGA, SEKELAN NCAMBELE KWAMADLATHU FARM, REDSDALE LOCATION, KWAFILE LOCATION LANGEWAGHT PLANTATION PROCEED TO NGQUMARHENI JUCTION TURN LEFT JOIN R56 PROCEED AND PASS MDLANTSIMBI FOREST AND THEN PASS ENGELE FOREST AND PASS MAGALELA SERVICE STATION TURN RIGHT JOIN N2 PROCEED AND PASS FOREST PLANTATION AND PASS GUY SAWMILL PROCEED AND PASS WEZA JUNCTION PROCEED AND TURN RIGHT JOIN MURCHISON PROCEED AND CROSS STOP STREET, CROSS MUSGRAVE STREET PROCEED AND TURN LEFT JOIN FIELD STREET TO HARDING TAXI RANK AND RETURN ON THE SAME ROUTE. NB:THERE ARE PICK UPS AND DROP OFFS ALONG THE WAY.
- 12.22 UMZIMKULU (RIVERSIDE) TO UNDERBERG, FROM RIVERSIDE TAXI RANK JOIN T8 PASS UNCEDO STORE,KINGSCORE PROCEED AND TURN RIGHT JOIN R617 THEN PROCEED AND PASS BUSHMANSNE BRANCH PASS BIRCH FARM PROCEED AND PASS ROAD BRANCH CROSS UMZIMKULU RIVER BRIDGE PROCEED AND UNDERBERG RACE COURSE PROCEED PASS UNDERBERG SPAR, PROCEED PASS HIMEVILLE BRANCH TURN RIGHT TO UNDERBERG TAXI RANK AND RETURN ON THE SAME ROUTE.
- 12.23 FROM:UMZIMKULU RIVERSIDE TO DESTINATION:PIETERMARITZBURG FROM UMZIMKULU RIVERSIDE TAXI RANK JOIN T8 ROAD PROCEED AND PASS CREIGHTON PROCEED AND JOIN R612 PROCEED AND JOIN R56 PROCEED AND PASS RICHMOND PROCEED AND JOIN ALEXANDER ROAD PROCEED AND TURN LEFT JOIN CHIEF ALBERT LUTHULI STREET TURN RIGHT JOIN LANGALIBALELE STREET TURN LEFT JOIN BOSCHOFF STREET TURN LEFT TO PIETERMARIZBURG TAXI RANK AND RETURN ON THE SAME ROUTE.
- FROM UMZIMKULU RIVERSIDE TO DESTINATION: DURBAN FROM UMZIMKULU RIVERSIDE TAXI RANK JOIN T8 PROCEED PASS CREIGHTON AND JOIN R612 TURN RIGHT PROCEED PASS R612 TURN RIGHT PROCEED PASS IXOPO TURN LEFT JOIN R56 PROCEED PASS RICHMOND PROCEED AND TURN TO UMLAZI ROAD PROCEED AND JOIN N3 AND PASS COMPERDOWN PROCEED AND TURN LEFT TO RICHMOND ROAD DROP-OFF AND PROCEED TURN RIGHT TO CROMPTON ROAD, TURN LEFT TO M13 PROCEED TO JOIN N3 PROCEED TURN RIGHT TO BEREA ROAD AND TURN LEFT JOIN WEST STREET TURN LEFT TO DURBAN THEATRE LANE AND RETURN ON THE SAME ROUTE.

 NB.THERE ARE DROP OFFS ALONG THE WAY.
- 12.25 UMZIMKULU(RIVERSIDE) TO DESTINATION: UMZIMKULU TAXI RANK FROM UMZIMKULU RIVERSIDE TAXI RANK JOIN T8 ROAD PROCEED AND PASS MALENE SAW MILL PROCEED AND CROSS NGWANGWANE BRIDGE PROCEED AND PASS SANYONGWANA HIGH SCHOOL PROCEED AND CROSS UMZIMKULU BRIDGE PROCEED PASS MONDI, CREIGHTON PROCEED TURN RIGHT JOIN T52 PROCEED AND PASS MAHEHLE LOCATION PROCEED AND PASS NCOMANI HIGH SCHOOL PROCEED AND TURN RIGHT TO JOIN R56 AND TURN RIGHT TO UMZIMKULU TAXI RANK AND RETURN ON THE SAME ROUTE.
- 12.26 UMZIMKULU (RIVERSIDE) TO DESTINATION:IXOPO FROM UMZIMKULU RIVERS TAXI RANK JOIN T8
 ROAD PROCEED AND PASS MALENGE SAW MILL PROCEED AND CROSS NGWANGWANE BRIDGE
 PROCEED AND PASS SONYONGWANA HIGH SCHOOL PROCEED AND CROSS UMZIMKULU BRIDGE
 PROCEED AND PASS MONDI PROCEED AND PASS CREIGHTON PROCEED AND PASS MEALIES
 FACTORY JOIN R612 PROCEED AND PASS TREATED TIMBER PROCEED AND PASS ESKOM PROCEED
 CLOVER SA PROCEED AND TURN RIGHT JOIN MARGARET ROAD AND TURN LEFT TO IXOPO TAXI RANK
 AND RETURN ON THE SAME ROUTE.NB:THERE ARE PICK-UPS AND DROP-OFFS ALONG THE WAY.



LGKZNG26-2018-OCT

REGION: ALL

1) **Application Number: APP0103070**

Applicant: FF NTULI 3) ID NO. 7702070395086

Association: NEWLANDS-WEST TAXI ASSOCIATION

Existing Licence Holder: NOT APPLICABLE

ID NO. NOT APPLICABLE

2) Gazette Number: LGKZNG26-2018-OCT

4) Applicant Address:

F1400

NTUZUMA TOWNSHIP

4360

6) **Existing Licence Holder Address:**

NOT APPLICABLE

Type of application: NEW OPERATING LICENCE 8) **Operating Licence Number: NOTAVAILABLE**

9) Vehicle Type: MINIBUS 10) 1 X 14 (SEATED) + 0 (STANDING)

11) Region: GREATER NORTH

NEWLANDS WEST TO DURBAN FROM NEWLANDS WEST/WESTRIDGE(NEWLANDS WEST)TO DURBAN 12.1 TO ALL THE ROUTES WITHIN THE NEWLANDS WEST AREA INTO NEWLANDS WEST DRIVE RIGHT INTO INANDA ROAD (M21)AND ALONG ANY OF THE FOLLOWING ROUTES: I. RIGHT INTO THE N2 LEFT INTO UMGENI ROAD, RIGHT INTO ALPINE ROAD INTO BRICKFIELD ROAD LEFT INTO RAMSAY AVENUE, INTO BEREA ROAD NORTH INTO OLD DUTCH ROAD INTO ALICE STREET AND PROCEED TO RANK NO.69 ON ALICE STREET OR ALONG ALICE STREET RIGHT INTO SOLDIERS WAY, RIGHT INTO PINE STREET, RIGHT INTO FIELD STREET AND PROCEED TO THE TAXI STOP ON FIELD STREET.

(RESTRICTED FROM PICKING UP ON FORWARD LEG BETWEEN ALPINE ROAD AND BRICKFIELD ROAD) (RE RESTRICTED FROM SETTING DOWN ON RETURN LEG BETWEEN ALPINE AND BRICKFIELD ROAD).

II. RIGHT INTO THE N2 LEFT INTO UMGENI ROAD (M19) OR ALONG INANDA ROAD, INTO SEA COW ROAD, RIGHT INTO NORTH COAST ROAD, INTO UMGENI ROAD, SOLDIERS WAY, RIGHT INTO PINE STREET, RIGHT INTO FIELD STREET, AND PROCEED TO THE TAXI STOP ON FIELD STREET OR PROCEED ALONG FIELD STREET, LEFT INTO QUEEN STREET, RIGHT INTO RUSSEL STREET, RIGHT INTO ALICE STREET AND PROCEED TO RANK NO.69 ON ALICE STREET.

(RESTRICTED FROM PICKING UP ON FORWARD LEG ALONG UMGENI ROAD. RE RESTRICTED FROM SETTING DOWN ON RETURN LEG ALONG UMGENI ROAD).

ON THE RETURN TRIP TO NEWLANDS WEST, NO PASSENGERS MAY BE SET DOWN UNTIL REACHING NEWLANDS WEST DRIVE OR BRIARDALE DRIVE.



LGKZNG26-2018-OCT

REGION: ALL

12.2 DURBAN TO NEWLANDS.

FROM RANK NO.69 ALICE STREET, RIGHT INTO SOLDIERS WAY, RIGHT INTO LEOPOLD STREET, INTO CANONGATE ROAD, INTO THE N3,INTO THE N2,LEFT INTO THE M19 OFF RAMP, LEFT INTO INANDA ROAD, LEFT INTO NEWLANDS WEST DRIVE OR BRIARDALE DRIVE AND CONTINUE ALONG ANY OF THE NEWLANDS WEST ROUTE TO NEWLANDS/WESTRIDGE.

ALTERNATIVE

FROM THE TAXI STOP ON FIELD SREET, ALONG FIELD STREET, LEFT INTO LEOPOND STREET, INTO CANONGATE ROAD, INTO THE N3INTO THE N2LEFT INTO THE M19 OFF RAMP LEFT INTO INANDA ROAD, LEFT INTO NEWLANDS WEST DRIVE OR BRIARDALE DRIVE AND CONTINUE ALONG ANY OF THE NEWLANDS WEST ROUTES TO NEWLANDS/WESTRIDGE.

ALTERNATIVELY.

FROM THE TAXI STOP ON FIELD STREET, ALONG FIELD STREET LEFT INTO LEOPOLD STREET, INTO CANONGATE ROAD, INTO N3, INTO N2, LEFT INTO THE M19 OFF – RAMP, LEFT INTO INANDA ROAD, LEFT INTO NEWLANDS WEST DRIVE.

OR

BRIARDALE DRIVE AND CONTINUE ALONG ANY OF THE NEWLANDS WEST ROUTES TO NEWLANDS WEST /WESTRIDGE.

ALTERNATIVELY

FROM THE TAXI STOP ON FIELD STREET, ALONG FIELD STREET INTO ALBERT STREET, INTO UMGENI ROAD INTO NORTH COAST ROAD [INTO UMGENI ROAD (M19), RIGHT INTO THE N2 OFF – RAMP OR

INTO NORTH COAST ROAD, RIGHT INTO SEA COW LAKE ROAD, INTO INANDA ROAD AND PROCEED AS IN (1.3).

- 12.3 FROM NEWLANDS WEST (CASTLEHILL AREAI/MILARINA DRIVE, VIA NEWLANDS WEST PARK REHABILITATION CENTRE(KHULULA HOUSING PROJECT),INTO BRIARDALE DRIVE, ALONG BRIARDALE DRIVE, RIGHT INTO INANDA ROAD, RIGHT INTO THE N2,INTO N3,INTO BEREA ROAD NORTH, INTO OLD DUTCH ROAD, INTO ALICE STREET AND PROCEED TO RANK NO.69 ON ALICE STREET.
- 12.4 FROM NEWLANDS WEST B5,INTO CASTLEHILL DRIVE, LEFT INTO HILLDALE DRIVE, RIGHT INTO BRIARDALE DRIVE, RIGHT INTO INANDA ROAD, RIGHT INTO THE N2,ALONG INTO THE N3,ALONG THE N3 INTO BEREA NORTH, INTO OLD DUTCH ROAD, INTO ALICE STREET, AND PROCEED TO RANK NO.69 ON ALICE STREET.



LGKZNG26-2018-OCT

REGION: ALL

1) Application Number: APP0103161

3) Applicant: MH NDLOVU ID NO. 4910045644081

Association: PINETOWN TAXI OWNERS ASSOC.(HILL

STREET)

5) Existing Licence Holder: NOT APPLICABLE

ID NO. NOT APPLICABLE

2) Gazette Number: LGKZNG26-2018-OCT

4) Applicant Address: C37 WAKEFIELD HOUSE PINETOWN

3610

6) Existing Licence Holder Address:

NOT APPLICABLE

7) Type of application: NEW OPERATING LICENCE

9) Vehicle Type: MINIBUS TAXI

11) Region: DURBAN WEST

8) Operating Licence Number: 1261184

1 X 9-16 (SEATED) + 0 (STANDING)

12.1 PINETOWN TO DURBAN.

FROM LINK ROAD TAXI RANK IN PINETOWN, LEFT INTO FORD ROAD, INTO CHAPEL STREET, RIGHT INTO CROMPTON STREET, LEFT INTO UNDERWOOD ROAD ALONG BARTLETT ROAD, STAPPLETON ROAD, ENTABENI ROAD AND CARVELL ROAD TO MAIN ROAD (M5) AND PROCEED ALONG M5 WHICH BECOMES SARNIA ROAD INTO UMBILO (R102), RIGHT INTO BEREA ROAD, INTO LANCERS ROAD, LEFT INTO WARWICK AVENUE, RIGHT INTO ALICE STREET, RIGHT INTO SOLDIERS WAY, LEFT INTO COMMERCIAL ROAD. LEFT INTO ALIWAL STREET, LEFT INTO ORDNANCE ROAD, INTO LEOPOLD STREET, LEFT INTO MARKET ROAD AND PROCEED TO RANK 95 ON MARKET ROAD.

10)

RETURN.

1.1. FROM RANK 95 IN MARKET ROAD, LEFT INTO MOORE ROAD, RIGHT INTO (M4) SOUTHERN FREEWAY, TAKE OFF RAMP RIGHT INTO M7 (EDWIN SWALES DRIVE), RIGHT INTO SARNIA ROAD (M5) TO ROSSBURGH TAXI RANK 95 AND RETURN ALONG SARNIA ROAD (M5) WHICH BECOMES MAIN ROAD, UNDERWOOD ROAD, LEFT INTO OLD MAIN ROAD, LEFT INTO MOODIE STREET, RIGHT INTO HILL STREET, LEFT INTO LINK ROAD AND PROCEED TO THE LINK ROAD TAXI RANK IN PINETOWN.

ALTERNATIVE.

1.2. FROM RANK 95 IN MARKET ROAD FOLLOW THE SAME ROUTE AS IN 1.1 UP TO THE INTERSECTION BETWEEN SARNIA AND STELLA ROAD THEN PROCEED LEFT INTO AND ALONG STELLA ROAD UNTIL ITS JUNCTION WITH SARNIA ROAD AND PROCEED TO LINK ROAD TAXI RANK AS IN 1.1.

12.2 PINETOWN TO DURBAN MARKET.

5.1. FROM HILL STREET TAXI RANK, INTO HILL STREET, INTO ANDERSON ROAD, LEFT INTO OLD MAIN ROAD (M31) AN PROCEED TO JOIN INTO M13 AND PROCEED TO JOIN N3 TO DURBAN. UPON ENTERING DURBAN PROCEED LEFT TO BRICK FIELD ROAD TO DROP OFF ONLY AND RETURN INTO N3 AND TURN LEFT OFF THE N3 AT TOLLGATE TO DROP OFF ONLY. RETURN ONTO N3 AND PROCEED TO OLD DUTCH ROAD, TURN RIGHT INTO MARKET ROAD AND PROCEED TO RANK 122 TO DROP OFF AND PICK UP PASSENGERS.

RETURN TO N3 AND PROCEED ALONG BEREA ROAD SOUTH TO JAN SMUTS HIGHWAY AND PROCEED ALONG M13 INTO OLD MAIN ROAD (M31)AND TURN LEFT INTO ANDERSON STREET OR MOODIE STREET TO THE RANK IN HILL STREET.

ALTERNATIVE 1.

5.2. FROM PINETOWN TAXI RANK, INTO HILL STREET, INTO ANDERSON ROAD, RIGHT INTO OLD MAIN ROAD (M31) AND PROCEED ALONG (M31 TO M13 BECOMING JAN SMUTS HIGHWAY, LEFT INTO BEREA ROAD NORTH AND PROCEED TO OLD DUTCH ROAD, RIGHT INTO MARKET ROAD TO RANK 122 AND RETURN ALONG THE SAME ROUTE IN REVERSE.



LGKZNG26-2018-OCT

REGION: ALL

12.3 PINETOWN TO MPUMALANGA T/SHIP.

1.1. FROM PINETOWN HILL STREET TAXI RANK TURN RIGHT HILL STREET THEN JOINING ANDERSON ROAD - TURN LEFT AT THE ROBOT INTO OLD MAIN RD, RIGHT INTO M13 PROCEED TO KLOOF TAXI STOP-DROPPING -TO GILLITS TAXI STOP DROPPING AND PICKING UP PASSENGERS- TO EMBERTON TAXI STOP DROPPING AND PICKING UP PASSENGERS JOIN N3-TO CLIFFDALE TAXI STOP DROPPING AND PICKING UP PASSENGERS -ON THE N3 AT THE HAMMARSDALE INTERCHANGE TURN LEFT INTO P385 PASS WALLERS GARAGE TAXI STOP DROPPING AND PICKING UP PASSENGERS-HAMMARSDALE (WEBBER) TAXI STOP DROPPING AND PICKING UP PASSENGERS-HAMMARSDALE (WEBBER) TAXI STOP DROPPING AND PICKING UP PASSENGERS-TO UNIT 3 (C) TAXI STOP DROPPING AND PICKING UP PASSENGERS-TO UNIT 3 (C) PASSENGERS-UNIT 1 (A), BACK TO MPUMALANGA TAXI RANK DROPPING AND PICKING UP PASSENGERS AND RETURN TO PINETOWN TAXI RANK ALONG THE SAME ROUTE.

NB : ROUTE TO BE OPERATED STRICTLY IN ACCORDANCE WITH AGREEMENT WITH MPUMALANGA TAXI ASSOCIATION – LIMITED TO 37 VEHICLES PER DAY.

1.2 PINETOWN TAXI RANK TO HAMMARSDALE INDUSTRIAL AREA.

FROM PINETOWN HILL STREET TAXI RANK, RIGHT HILL STREET THEN JOINING ANDERSON ROAD TURN LEFT INTO OLD MAIN RD PROCEED AND TURN RIGHT INTO M13 PASS KLOOF, DROOPING AND PICKING UP PASSENGERS, TO MAYTIME, DROPPING AND PICKING UP PASSENGERS, TO GILLITS DROPPING AND PICKING UP PASSENGERS, TO EMBERTON DROPPING AND PICKING UP PASSENGERS, TO POLO PONY DROPPING AND PICKING UP PASSENGERS, JOINING N3 CLIFFDALE TAXI STOP DROPPING AND PICKING UP PASSENGERS, AND RETURN TO N3 AND PROCEED TO HAMMARSDALE INTERCHANGE, LEFT INTO P385 DROPPING AND PICKING UP PASSENGERS, TO WALLERS GARAGE, DROPPING AND PICKING UP PASSENGERS, TURN LEFT TOWARDS HAMMARSDALE INDUSTRIAL AREA, DROPPING AND PICKING UP PASSENGERS, TURN RIGHT TO HAMMARSDALE SHOPPING CENTRE DROPPING AND PICKING UP PASSENGERS, TURN RIGHT TO UMLABA VILLAGE, DROPPING AND PICKING UP PASSENGERS, RETURN BACK TO PINETOWN ALONG THE SAME ROUTE DROPPING AND PICKING UP PASSENGERS AND RETURN ALONG THE SAME ROUTE IN REVERSE.

NB : ROUTE TO BE OPERATED STRICTLY IN ACCORDANCE WITH AGREEMENT WITH MPUMALANGA TAXI ASSOCIATION – LIMITED TO 37 VEHICLES PER DAY.

12.4 4. PINETOWN TO SPRINGFIELD PARK.

FROM HILL STREET TAXI RANK INTO HILL STREET, INTO ANDERSON ROAD, RIGHT INTO OLD MAIN ROAD (M31) LEFT INTO ST. JOHNS AVENUE (M19), PROCEED ALONG M19 TO THE INTERSECTION WITH N2. TURNS LEFT SERVICE ROAD, RIGHT INANDA ROAD (M21) AND PROCEED TO SPRINGFIELD INDUSTRIAL PARK ALONG PALMFIELD ROAD (PICK UP AND DROP OFF) AND RETURN ALONG THE SAME ROUTE TO PINETOWN IN REVERSE.

NB: NO RANKING IS PERMITTED IN SPRINGFIELD AND PASSENGERS MAY ONLY BE PICKED UP AND OR SET AT DESIGNATED TAXI STOPS.

12.5 PINETOWN TO WESTWOOD MALL VIA WESTVILLE NORTH.

FROM PINETOWN HILL STREET NO 580 RIGHT INTO ANDERSON ROAD RIGHT INTO OLD MAIN ROAD, PROCEED TO COWIES HILL JOIN M13, PICK UP AND DROP OFF ALONG THE ROUTE E.G. WESTVILLE CENTRE AND RETURN LEFT INTO UNIVERSITY ROAD / ESSEX TERRANCE INTO WESTWOOD MALL RANK AND RETURN.

12.6 PINETOWN TO UNIVERSITY OF KWAZULU NATAL VIA WESTVILLE NORTH.

FROM HILL STREET TAXI RANK, RIGHT INTO ANDERSON, RIGHT INTO OLD MAIN ROAD, PROCEED TO COWIES HILL AND JOIN M13, DROP AND PICK UP PASSENGERS AT WESTVILLE CENTRE AND PROCEED STRAIGHT TO UNIVERSITY WESTVILLE CAMPUS AND RETURN USING THE SAME ROUTE. CONDITIONS NO DROPPING OR PICKING UP OF PASSENGERS OUTSIDE WESTWOOD MALL (UNIVERSITY ROAD/ESSEX TERRACE) ON RETURN TRIP.



LGKZNG26-2018-OCT

REGION: ALL

12.7 PINETOWN TO ISIPINGO

FROM PINETOWN HILL STREET TAXI RANK SAME AS UMLAZI NMR UP TO N2, LEFT EXIT 154 LEFT INTO GRIMSBY ROAD, PASS CLAIRWOOD HOSPITAL TAXI STOP, DROPPING PASSENGERS-TAKE RIGHT INTO M30/SOUTH COAST ROAD, LEFT INTO PRINCE MCWAYIZENI DRIVE, LEFT INTO OLD SOUTH COAST ROAD, LEFT INTO R102 DROPPING PASSENGERS, BECOMING JEFFELS ROAD, LEFT ALONG JEFFELS ROAD, RIGHT INTO OLD MAIN ROAD AND RANK AT THE INTERSECTION OF OLD MAIN ROAD AND PARDY ROAD. RETURN TRIP: RETURN TO M35/OLD MAIN ROAD, TURN RIGHT INTO R102 AND LEFT INTO N2 AND TAKE LEFT TO N3 TAKE LEFT INTO M13, TAKE LEFT EDEN ROAD, RIGHT M5/ STAPLETON ROAD, LEFT M31/OLD MAIN ROAD, TURN RIGHT INTO ESCOMBE ROAD, DROPPING PASSENGERS AT FRAME TAXI STOP, TURN LEFT TAKE SHEPSTONE ROAD, TURN RIGHT INTO CROMPTON STREET DROPPING PASSENGERS —TURN RIGHT INTO OLD MAIN ROAD, LEFT ANDERSON ROAD, LEFT STANFIELD LANE, RIGHT HILL STREET TAXI RANK.



LGKZNG26-2018-OCT

REGION: ALL

1) Application Number: APP0103171

3) Applicant: CHIPPAS BUS SERVICE

ID NO. 2000/072998/23

Association: NOT AVAILABLE

2) Gazette Number: LGKZNG26-2018-OCT

4) Applicant Address:

P.O BOX 91 DANHAUSER

3080

5) Existing Licence Holder: G.H.DESAI T/A CHIPPAS BUS 6) SERVICE G.H.DESAI T/A CHIPPAS BUS SERVICE

ID NO. 2010000010005

Existing Licence Holder Address:

P.O BOX 91 DANHAUSER

3080

10)

7) Type of application: NORMAL TRANSFER AND

CONVERSION

8) Operating Licence Number: 1322264

1 X 64 (SEATED) + 0 (STANDING)

9) Vehicle Type: BUS

11) Region: UTHUKELA

12.1 AS PER ANNEXTURE FOR CHIPPASVARIOUS ROUTES

2)

4)

8)



GAZETTE

LGKZNG26-2018-OCT

REGION: ALL

1) **Application Number:** APP0103712

Applicant: CHIPPAS BUS SERVICE **ID NO.** 200007299823 3)

Association: NOT AVAILABLE

Existing Licence Holder: G H DESAI T/A CHIPPAS BUS SERVICE G H DESAI T/A CHIPPAS BUS SERVICE

ID NO. 5601145073086

3080 **Existing Licence Holder Address:**

Gazette Number: LGKZNG26-2018-OCT

P.O BOX 91 **DANHAUSER**

P.O BOX 91

DANHAUSER

Applicant Address:

3080

7) Type of application: NORMAL TRANSFER AND

CONVERSION

9) Vehicle Type: BUS

11) Region: UTHUKELA

12.1

10) 1 X 65 (SEATED) + 13 (STANDING)

Operating Licence Number: 253505

AS PER ANNEXTURE FOR CHIPPASVARIOUS ROUTES



LGKZNG26-2018-OCT

REGION: ALL

1) Application Number: APP0103717

3) Applicant: HB NJILO ID NO. 6611250686084

Association: IMBALI 18,BB,& 14 TAXI ASSOCIATION

5) Existing Licence Holder: K NJILO

ID NO. 6101205735087

2) Gazette Number: LGKZNG26-2018-OCT

4) Applicant Address: BOX 368 PLESSISLAER PIETERMARITZBURG 3200

6) Existing Licence Holder Address:

Operating Licence Number: 1252185

BOX 368 PLESSISLAER PIETERMARITZBURG

3200

7) Type of application: DECEASED TRANSFER AND NEW

OPERATING LICENCE AND CONVERSION

9) Vehicle Type: MINIBUS 10) 1 X 15 (SEATED) + 0 (STANDING)

11) Region: UMGUNGUNDLOVU

12.1 FROM IMBALI 14, 18 & BB TO POINTS WITHIN THE PROVINCE OF KZN ONLY. NO PICKING UP OR SETTING DOWN OF PASSENGERS EN ROUTE.

12.2 IMBALI 1&2 (VIA FJSITHOLE OR MTHOMBOTHI)

MATHUNGA ROAD TERMINUS (KPE0002) SLATTER STREET TAXI TERMINAL(KPC0023).

FROM MATHUNGA, SINKWAZI,F.J.SITHOLE, SUTHERLAND, MOSES MABHIDA (EDENDALE),LONGMARKET, (LANGALIBALELE), RETIEF, PIETERMARITZ, SLATTER

OUTBOUND.

SLATTER STREET TAXI TERMINAL (KPC0023) TO MATHUNGA ROAD TERMINAS (KPE0002)

FROM SLATTER STREET, PIETERMARITZ, PINE, MOSES MABHIDA EDENDALE, SUTHERLANDS, F.J.SITHOLE, SINKWAZI, MATHUNGA.

ALTERNATIVE ROUTE

INBOUND.

A. MATHUNGA, SINKWAZI, MBHELEBHELE, SIKALE, MTHOMBOTHI, SIBHUBHU, SURTHERLAND, NOSES MABHUDA (EDENDALE), LANGALIBALELE (LONGMARKET), RETIEF, PIETERMARITZ

OUTBOUND:

A.1. PIETERMARITZ, WEST STREET BUS/TAXI STATION, WEST, LOOP, EDENDALE, SUTHERLAND, F.J.SITHOLE, SINKWAZI, MATHUNGA.

A.2. PIETERMARITZ, WEST STREET BUS/TAXI, STATION, WEST, BURGER, EDENDALE, SUTHERLAND, F.J. SITHOLE, SINKWAZI, MATHUNGA.

A.3. PIETERMARITZ, WEST STREET BUS/TAXI STATION, WEST, PRINCE ALFRED, CAMPDRIFT, EDENDALE, SUTHERLAND, F.J.SITHOLE, SINKWAZI, MATHUNGA.

B.1. PIETERMARITZ, WEST STREET BUS/TAXI STATION STATION, WEST, LOOP, EDENDALE, SUTHERLAND, SIBHUBHU, MTHOMBOTHI, SIKALE, MBHELEMBHELE, SINKWAZI, MATHUNGA.

B.2. PIETERMARITZ,WEST STREET BUS/TAXISTATION,WEST,BURGER,EDENDALE, SUTHERLAND,SIBHUBHU,MTHOMBOTHI,SIKALE,MBHELEMBHELE,SIKWAZI, MATHUNGA.

B.3. PIETERMARITZ, WEST STREETBUS/TAXI STATION, WEST, PRINCE ALFRED, CAMPDRIFT, EDENDALE, SUTHERLAND, SIBHUBHU, MTHOMBOTHI, SIKALE, MBHELEMBHELE, SNKWAZI, MATHUNGA.



LGKZNG26-2018-OCT

REGION: ALL

12.3 IMBALI UNIT BB TO SLATTER STREET PIETERMARITZBURG.

FROM TAXI RANK AT UNIT BB ALONG N1 ROAD, INTO N10 ROAD, INTO WILLOWFONTEIN ROAD, INTO FJ SITHOLE ROAD, LEFT INTO SUTHERLAND ROAD, RIGHT INTO EDENDALE ROAD, RIGHT INTO LONGMARKET STREET, (JABU NDLOVU STREET), LEFT INTO RETIEF STREET, LEFT INTO PIETERMARITZ STREET TO DESTINATION AT SLATTER STREET TAXI RANK PIETERMARITZBURG.

RETURN.

FROM SLATTER STREET TAXI RANK INTO PIETERMARITZ STREET TO WEST STREET TAXI RANK, RIGHT INTO LOOP STREET, INTO EDENDALE ROAD, LEFT INTO SUTHERLAND, RIGHT INTO FJ SITHOLE INTO WILLOWFONTEIN ROAD TO N10 INTO TAXI RANK AT UNIT BB.

RESTRICTION

NO PICKING UP AND DROPPING OFF ON ROUTE BETWEEN UNIT BB AND RANK IN PIETERMARITZBURG CENTRAL.

12.4 IMBALI UNIT 18 TO SLATTER STREET PIETERMARITZBURG

FROM RANK AT IMBALI UNIT 18 ALONG ROAD T3 INTO WILLOWFONTEIN ROAD FROM HERE SAME ROUTE AS ROUTE 1: FROM TAXI RANK AT UNIT BB ALONG N1 ROAD, INTO N10 ROAD, INTO WILLOWFONTEIN ROAD,INTO FJ SITHOLE ROAD, LEFT INTO SUTHERLAND ROAD, RIGHT INTO EDENDALE ROAD, RIGHT INTO LONGMARKET STREET, (JABU NDLOVU STREET), LEFT INTO RETIEF STREET, LEFT INTO PIETERMARITZ STREET TO SLATTER STREET RANK PIETERMARITZBURG.

RETURN

FROM SLATTER STREET RANK INTO PIETERMARITZ STREET TO WEST STREET RANK, INTO WEST STREET, RIGHT INTO LOOP STREET, INTO EDENDALE ROAD LEFT INTO SUTHERLAND , RIGHT INTO FJ SITHOLE INTO WILLOWFONTEIN ROAD INTO T3 TO RANK IN UNIT 18

RESTRICTION

SAME RESTRICTION AS IN ROUTE 1.



LGKZNG26-2018-OCT

REGION: ALL

1) Application Number: APP0103739

Applicant: GZ MATHENJWA ID NO. 6212035878086

Association: HLUHLUWE L.AND L.DIST. TAXI OWNERS

ASS

3)

5) Existing Licence Holder: NOT APPLICABLE

ID NO. NOT APPLICABLE

2) Gazette Number: LGKZNG26-2018-OCT

4) Applicant Address: P.O. BOX 3477 MTUBATUBA

6) Existing Licence Holder Address:

NOT APPLICABLE

7) Type of application: NEW OPERATING LICENCE

9) Vehicle Type: MINIBUS

8) Operating Licence Number: LGKZN0603000202

10) 1 X 15 (SEATED) + 0 (STANDING)

11) Region: UMKHANYAKUDE

12.1 HLUHLUWE TO MTUBATUBA

FROM HLUHLUWE TOWN, TURN RIGHT INTO R22 ROAD, PASS MKONGE FARM, TURN LEFT ONTO N2 ROAD, PASS BUSHLANDS AREA, MFEKAYI, CHARTERS CREEK, SHIKISHELA AREA, TURN LEFT ONTO R618 ROAD TO MTUBATUBA TOWN TAXI RANK AND RETURN USING THE SAME ROUTE.

12.2 HLUHLUWE TO EMPANGENI

FROM HLUHLUWE TURN RIGHT ONTO R22 ROAD PASS MKONGE FARM, TURN LEFT ONTO N2 ROAD PROCEED TO MTUBA, KWAMSANE, MFOLOZI, MBONAMBI AREA, TURN RIGHT ONTO D249 NSELENI ROAD, PROCEED ONTO D342 ROAD, RICHARDSBAY, TURN RIGHT ONTO N2 ROAD, PASS NSEZI RIVER, TURN RIGHT ONTO R102 ROAD, PASS EMPANGENI RAIL AND BACK.

12.3 HLUHLUWE TO DURBAN

FROM HLUHLUWE TOWN, USING THE SAME ROUTE AS ABOVE ON N2 ROAD, PASS EMPANGENI RAIL, DLANGEZWA, ON R102 ROAD PASS MTHUNZINI TURN LEFT ONTO R66 ROAD, GINGINDLOVU PROCEED TO DOKODWENI, TURN RIGHT ONTO N2 ROAD, TURN LEFT TO TUGELA PLAZA AND RIGHT ONTO 258 ROAD MADADENI, PROCEED TO N2 ROAD, TURN RIGHT ONTO R74 ROAD, TURN RIGHT ONTO D233 ROAD, PROCEED ONTO R102 ROAD, PASS ESHAKA VILLAGE, PROCEED ONTO M4 ROAD BALLITO, PROCEED ONTO N2 ROAD, PASS M43 ROAD TONGAAT.

12.4 HLUHLUWE TO MKUZE

FROM HLUHLUWE TOWN, TURN ONTO R22 ROAD, TURN LEFT ONTO N2 ROAD, PASS NGWENI, MHLOSINGA, BAYALA, TURN RIGHT ONTO TO MKHUZE TAXI RANK AND BACK.



LGKZNG26-2018-OCT

REGION: ALL

1) Application Number: APP0103797

3) Applicant: KO BUTHELEZI ID NO. 5711095481088

Association: MAHLABATHINI-ULUNDI TRANS.

ASSOCIATION

5) Existing Licence Holder: NOT APPLICABLE

ID NO. NOT APPLICABLE

2) Gazette Number: LGKZNG26-2018-OCT

4) Applicant Address: P.O. BOX 503 MAHLABATHINI

6) Existing Licence Holder Address:

NOT APPLICABLE

7) Type of application: NEW OPERATING LICENCE

9) Vehicle Type: MINIBUS

LGKZN0803000423

8)

10) 1 X 15 (SEATED) + 0 (STANDING)

Operating Licence Number:

11) Region: ZULULAND

12.1 FROM ULUNDI PLAZA TAXI RANK JOIN PRINCESS MAGOGO ROAD AND JOIN R66, PROCEED LEFT ALONG R66 UNTIL JOINING DOKODWENI RAM PLAZA STRAIGHT INTO N3. PROCEED ALONG N3 UNTIL DURBAN, TURN LEFT INTO ALICE STREET AND OFF-LOAD, TURN RIGHT UMNGENI ROAD (R102) AND TURN RIGHT INTO OSBORNE TAXI RANK (DURBAN STATION) OFF-LOAD AND LOAD, PROCEED WITH STAMFORT HILL ROAD AND TURN RIGHT INTO ARGYLE STREET (M4) NORTH COAST, TURN LEFT INTO UMHLANGA RIDGE INTO N2 NORTH OR PROCEED WITH M4 NORTH AND JOIN N2 NORTH AT BALLITO JUNCTION. RETURN TO ULUNDI PLAZA TAXI RANK USING THE SAME ROUTE.

12.2 ULUNDI TO EMPANGENI

FROM ULUNDI PLAZA TAXI RANK JOIN PRINCESS MAGOGO ROAD AND PROCEED TO KIND DINIZULU HIGHWAY (R66) AND JOIN R34 AND TURN INTO BIYELA STREET TO OK TAXI RANK, OFFLOADING AND LOADING, REJOIN R34 TO MAXWELL OLD TAXI RANK LOAD AND OFF-LOAD. RETURN TO ULUNDI PLAZA TAXI RANK USING THE SAME ROUTE.

12.3 ULUNDI TO MELMOTH

FROM ULUNDI PLAZA TAXI RANK JOIN PRINCESS MAGOGO ROAD AND PROCEED TO KIND DINIZULU HIGHWAY (R66) AND JOIN R34, TURN LEFT TO MELMOTH, TURN LEFT INTO VICTORIA STREET INTO MELMOTH TAXI RANK. RETURN TO ULUNDI PLAZA TAXI RANK USING THE SAME ROUTE.

12.4 ULUNDI TO VRYHEID

FROM ULUNDI PLAZA TAXI RANK JOIN PRINCESS MAGOGO ROAD AND PROCEED TO KIND DINIZULU HIGHWAY (R66). TURN LEFT INTO R34 AND PROCEED ALONG THE ROAD INTO VRYHEID AND JOIN CHURCH STREET INTO VRYHEID PLAZA TAXI RANK, OFF-LOAD AND LOAD. PROCEED TO STRETCH CRESCENT STREET DIRECT TO THE RAILWAY STATION TAXI RANK. RETURN TO ULUNDI PLAZA TAXI RANK USING THE SAME ROUTE.

12.5 ULUNDI TO NONGOMA

FROM ULUNDI PLAZA TAXI RANK JOIN PRINCESS MAGOGO ROAD AND PROCEED TO KIND DINIZULU HIGHWAY, TURN RIGHT INTO R66 AND PROCEED TO NONGOMA, OFF-LOAD AND LOAD. RETURN TO ULUNDI PLAZA TAXI RANK USING THE SAME ROUTE.

12.6 ULUNDI TO MANDINI

FROM ULUNDI PLAZA TAXI RANK JOIN PRINCESS MAGOGO ROAD AND JOIN R66, PROCEED UNTIL JOINING R102 AND TURN RIGHT PASSING GINGINDLOVU, TURN RIGHT INTO MANDINI ROAD AND PROCEED TO MANDINI PLAZA TAXI RANK. RETURN TO ULUNDI PLAZA TAXI RANK USING THE SAME ROUTE.

12.7 ULUNDI TO JOHANNESBURG

FROM ULUNDI PLAZA TAXI RANK JOIN PRINCESS MAGOGO ROAD AND JOIN R66 SOUTH, PROCEED AND JOIN R34 NORTH, JOIN N11 NORTH TO R23 PASSING VOLKRUST AND JOIN N3 NORTH AND TURN LEFT INTO VOSLOORUS TAXI RANK, OFFLOAD AND REJOIN N3 NORTH. JOIN M1 NORTH INTO M2 EAST TURNING INTO RISSIK STREET PROCEED AND TURN RIGHT INTO DEVILLIERS STREET AND TURN LEFT INTO WANDERERS STREET, PARK CITY TAXI RANK, OFF-LOAD AND LOAD. RETURN TO ULUNDI PLAZA TAXI RANK USING THE SAME ROUTE.



LGKZNG26-2018-OCT

REGION: ALL

12.8 ULUNDI TO NKANDLA

FROM ULUNDI PLAZA TAXI RANK JOIN PRINCESS MAGOGO ROAD AND JOIN R66 SOUTH AND JOIN R68 NORTH. TURN LEFT INTO NKANDLA ROAD AND PROCEED TO NKANDLA TAXI RANK, OFF-LOAD AND LOAD. RETURN TO ULUNDI PLAZA TAXI RANK USING THE SAME ROUTE.

12.9 ULUNDI TO NQUTHU VAI BABANANGO

FROM ULUNDI PLAZA TAXI RANK JOIN PRINCESS MAGOGO ROAD AND JOIN R66 SOUTH AND JOIN R68 TO BABANANGO, OFF-LOAD AT BABANANGO TAXI RANK. PROCEED ALONG R68 TO NQUTHU TAXI RANK, OFF-LOAD AND LAOD. RETURN BACK TO ULUNDI PLAZA TAXI RANK USING THE SAME ROUTE.

12.9

Mangosuthu Highway.



GAZETTE

LGKZNG26-2018-OCT

REGION: ALL

1) Application Number: APP0103811 2) Gazette Number: LGKZNG26-2018-OCT 3) **Applicant: S.E JINGELA** 4) Applicant Address: **ID NO.** 6311305700085 P.O. BOX 574 Association: M.N.R (UMLAZI WEST) TAXI ASSOCIATION **SUMMERFIELD MONTCLAIR** 4004 5) Existing Licence Holder: NOT APPLICABLE 6) **Existing Licence Holder Address: ID NO. NOT APPLICABLE** NOT APPLICABLE Type of application: NEW OPERATING LICENCE 7) 8) Operating Licence Number: LKNKZN0128806 9) Vehicle Type: MINIBUS TAXI 10) 1 X 9-16 (SEATED) + 0 (STANDING) 11) Region: NINGIZMU 2 12.1 APPROVED ROUTES M.N.R. UMLAZI WEST TAXI ASSOCIATION From the corner of Nqewele Road and Ukhozi Road (Umlazi Station) along Ngqwele Road, left into Road No 804, into Zihlahla Road, Right into Ukhozi Road, left into Mangosuthu Highway and proceed to cnr rd 1202 and Mangosuthu Highway (Ezindongeni). 12.2 Route 2 From Corner Ngqwele Road and Ukhozi Road (Umlazi Station), along Ukhozi Road, left into Mangosuthu Highway, and proceed to corner of road 1202 and Mangosuthu Highway (Ezindongeni) 12.3 3a. From the corner of Ngqwele Road and Ukhozi Road(Umlazi Station), along Ngqwele Road, right into Mangosuthu Highway, left into Josiah Dlamini Road, into Road no.1102, left into Road no.1103, right into Mangosuthu Highway and proceed to Ezindongeni. 3b. From the corner of Ngqwele Road and Ukhozi Road(Umlazi Station), along Ukhozi Road, right into 12.4 Mangosuthu Highway, left into Josiah Dlamini Road, right into Mpevu Road, left intoRoad no 108075 and return, left into Mpevu Road, left into Scqalaba Avenue, right into Mpevu Road, right into Road no.1002, left into Road no.1103, right into Mangosuthu Highway and proceed Ezindongeni. 12.5 4. From the corner of Ngqwele Road and Ukhozi Road(Umlazi Station), along Ngqwele Road, into Road no.1103, left into Road no.1204 and proceed to Ezindongeni. 5. From the corner of Ngqwele Road and Ukhozi Road (Umlazi Station), along Ngqwele Road, left into 12.6 Mangosuthu Highway, right into Road no.1403, into Road no.1203, right into Road no.1204 and proceed to Ezindongeni 6. From corner of Ngqwele Road and Ukhozi Road (Umlazi Station), along Ngqwele Road, left into Mangosuthu 12.7 Highway, right into Road no 1204, left into Road no 1203, into road no 1403, left intoPhila Ndwandwe Road, left into Mangosuthu Highway and proceed to Ezindongeni. 12.8 8. From the corner of Nggwele Road and Ukhozi Road (Umlazi Station), along Nggwele Road, into Road No.1103, right into Mabhudu Road, left into Mqangala Road, right into Maphutha Road, and return along Maphitha Road, left into Mgangala Road, right into Maphitha Road, and return along Maphutha Road, left into Mgangala Road, right into Mabhuda Road, right into Road No.1103, left into Road No.1204 and proceed to Ezindongeni.

9. From corner of Ngqwele Road and Ukhozi Road (Umlazi Station), along Ngqwele Road, left intoMnagosuthu

Highway, left into Road No. 403, right into Veni Yeni Road, right into Solomon Mahlangu Road, left into



LGKZNG26-2018-OCT

REGION: ALL

| 12.10 | FROM ALL THE ROUTES (1-) ABOVE INTO MANGOSUTHU HIGHWAY THEN: (A) EMAWELENI

Left into Road No. 2003 and proceed to Emalweni and return to Umlazi Station along any of the routes above.

(B) UMSHIYENI HOSPITAL

Left into road leading to Emshiyeni Hospital dropping off and picking up passengers and return to Umlazi Station along any of the routes.

(C) EZIMBUZINI TAXI RANK:

Right into Veni Yeni Road, into road No 12, into Old South Coast Road, to Reunion Station to drop off passengers and return along Old South Coast Road, into Road No 12 and proceed to Ezimbuzini Taxi Rank.

From Ezimbuzini Taxi Rank, into Road No 12 into Veni Yeni, Mangosuthu Highway and proceed along any routes (1-9) above.



LGKZNG26-2018-OCT

REGION: ALL

12.11 D.UMLAZI TO DURBAN

(i)Pine Street North Taxi Rank into the M4, right into West Street, Field Street, Pine Street

(ii)University Avenue Taxi Rank into M4, left into Moore Road, Warwick Avenue, Alice Street, Soldiers Way, Pine Street, Russell Street, Leopold Road, Market Road, Service Road, University Avenue Taxi Rank

(iii)Point Road into West Street, right into Point Road, Waterfront, return along Point Road, into Shepstone Street, Bay Terrace, Stanger Street, Pine Street to University Avenue or Pine Street.

(iv) Dalton Taxi Rank: M4 (Southern Freeway), left Edwin Swales off -ramp, right into South Coast Road, into Edwin Swales VC Drive, into Umbilo Road, Gale Street, Moore Road, right into Sydney Road/ Williams Road to Dalton Taxi Rank. Alternatively South Coast Road, Wisely Road, Maydon Road, left into Moore Road, into Williams Road/Sydney Road, into Dalton Road Taxi Rank.

(v)Clairwood

- (a) Clairwood via Montclair Mangosuthu Highway, left Old South Coast Road, left into Pendlebury Road, right into Leicester Road, left into Kenyon Howden Road, right into Montclair Road, right into Wood Road, into Roland Chapman Drive, right into Blamey Road, right into South Coast Road, Mangosuthu Highway...Umlazi
- (b) Clairwood Mangosuthu Highway, Old South Coast Road, South Coast Road, right into Sirdar Road, and return along South Coast Road, right into Mangosuthu Highway...Umlazi
 RESTRICTION: NO PICKING UP OF PASSENGERS WITHIN THE MONTCLAIR AREA FROM ENTERING PENDLEBURY ROAD UNTIL REACHING SOUTH COAST ROAD.

(vi) Jacobs:

(a). Mangosuthu Highway, M4 (Southern Freeway), Himalayas Road off-ramp, right into
Duranta Road, left into Lansdowne Road, right into Lerwick Road, left into Chamberlain
Road, left into Bluff Road, left into South Coast Road or return along some route to Umlazi.
(b). Jacobs via Werna- Mangosuthu Highway, South Coast Road, right into Himalayas Road, Continue along
Himalayas Road and continue as per route (a) above.

(vii) Bluff:

Mangosuthu Highway, M4 (Southern Freeway), Himalayas off-ramp into Services Road, right into Duranta Road, left into Tara Road, into Grays Inn Road, and proceed right into Tara Road, into Richarson Road, into Wesely Road left Into Lighthouse Road, left into Bluff Road (M16), and proceed to South Coast Road left into South Coast Road, right into Mangosuthu Highway and proceed to starting point as per the forward route in reverse.

CONDITIONS: NO PICKING UP OF PASSENGERS ALONG THE ROUTE OTHER THAN THOSE DESTINED FOR UMLAZI

(viii) Springfield Park:

From Ezindongeni as referred to in route 1 to 9 proceed from Mangosuthu Highway into and along N2, right into Inanda Road (M21) to Springfield Industrial Area, dropping off passengers and picking up at designated Taxi Stops and turn left into Seacow Lake Road and return along SeaCow Lake Road to Inanda Road (M21) at Rochdale Park intersection, turn right into Inanda Road, left onto N2 and return to Umlazi along the same route in reverse.

CONDITIONS: NO PASSENGERS MAY BE PICKED UP AT SPRINGFIELD PARK OR ALONG INANDA ROAD AND SEA COW LAKE ROAD, OTHER THAN THOSE DESTINED FOR UMLAZI



LGKZNG26-2018-OCT

REGION: ALL

12.12 11. Pinetown

11.1- via New Germany

Mangosuthu Highway, N2 fREEWAY, n3(Western Freeway), M13, left into Eden Road, off-ramp right into Stapleton Road, left into Old Main Road, right into Eskim Road, left into Shepstone Road, right into Crompton Street, right into Hill Street and proceed to Taxi Rank

11.2- Old Main Road

Mangosuthu Highway, N2 Freeway, N3 Western Freeway, M13 left into Eden Road, off-ramp right into Stapleton Road, left into Old Main Road, left into Crompton Street, right into Hill Street and proceed to Taxi Rank. 11.3- Westmead

Mangosuthu Highway, N2 Freeway, N3 Western Freeway, right into Richmond Road, left into Westmead Road, right into Albert Road, left into Alexander Road, left into Trafford Road, right into Gillits Road, left into Richmond Road, into Old Main Road, right into Crompton Street, right into Hill Street and proceed to the Taxi Rank

12.13 ROUTE 10A(iv)Dalton Taxi Rank

M4(Southern Freeway), left Edwin Swales off-ramp, right into South Coast Road, into Edwin Swales VC Drive, into Umbilo Road, Gale Street, Moore Road, right into Sydney Road / Williams Road to Dalton Taxi Rank. Alternatively South Coast Road, Wesley Road, Maydon Road, left into Moore Road, into Williams Road / Sydney Road, into Dalton Taxi Rank.

(V) Clairwood:

(a) Clairwood via Montclair - Mangosuthu Highway, left Old South Coast, left into Pendlebury Road, right into Leiscester Road, left intop Kenyon Howden Road, right into Montclair Road, right into Wood Road, into Roland Chapman Drive,right into Blamey Road, right into South Coast Road, Mangosuthu Highway....Umlazi

(b) Clairwood

Mangosuthu Highway, Old South Coast Road, South Coast Road, right into Sirdar Road, and return along South Coast Road, right into Mangosuthu Highway....Umlazi.

RESTRICTION: NO PICKING UP OF PASSENGERS WITHIN THE MONTCLAIR ARE FROM ENTERING PENDLEBURY ROAD UNTIL REACHING SOUTH COAST ROAD.

(Vii) Bluff

Mangosuthu Highway, M4 (Southern Freeway), Himalayas off- ramp into Services Road right into Duranta Road left into Tara Road into Grays Inn Road and proceed right into Tara Road, into Richardson Road into Weseley Road left into Lighthouse Road left into Bluff Road (M16) and proceed to South Coast Road Left into South Coast Road right into Mangosuthu Highway and proceed to Starting point as per the forward route route in reverse.

CONDITIONS: NO PICKING UP OF PASSENGERS ALONG THE ROUTE OTHER THAT THOSE DESTINATED FOR UMLAZI.



LGKZNG26-2018-OCT

REGION: ALL

12.14 ROUTE 10B

FROM ALL THE ROUTES (1 - 9) ABOVE INTO MANGOSUTHU HIGHWAY THEN:

10. (A.) EMAWELENI:

Left into road no. 2003 and proceed to Emaweleni and return to Umlazi Station along any of the routes above.

10. (B.) UMSHIYENI HOSPITAL:

Left into a road leading to Emshiyeni Hospital dropping off and picking up passengers and return to Umlazi Station along any of the routes above.

10. (C.) EZIMBUZINI TAXI RANK:

Right into Veni Yeni Road, into road no. 12, into Old South Coast Road, to Reunion Station to Drop off passengers and return along Old South Coast Road, into Road no. 12 and proceed to Ezimbuzini Taxi Rank.

RETURN – From Ezimbuzini Taxi Rank, into Road no. 12 into Veni Yeni, Mangosuthu Highway and proceed along any of routes (1-9) above.

10 (D.) UMLAZI TO DURBAN:

- (i) Pine Street North Taxi Rank: Into the M4, right into West Street, Field Street, Pine Street
- (ii) University Avenue Taxi Rank: Into M4, left into Moore Road, Warwick Avenue, Alice Street, Right into Grey Street, Pine, Russel, Leopold Road, Market, Service Road, University Avenue T/R.
- (iii) Point Road: West Street, right into Point Road, right into Bay Terrace, right into Shepstone Street, left into Pine Street to Pine Street or University Avenue Taxi Rank.
- (iv) Dalton Taxi Rank: M4 (Southern Freeway), left Edwin Swales off-ramp, right into South Coast Road, into Edwin Swales VC Drive, into Umbilo Road, Gale Street, Moore Road, Right into Sydney Road / Williams Road to Dalton Taxi Rank. Alternatively South Coast Road, Wisely Road, Maydon Road, Left into Moore Road, into Williams Road / Sydney Road, into Dalton Road Taxi Rank.

(v) Clairwood:

- (a) Clairwood via Montclair Mangosuthu Highway, left Old South Coast Road, left into Pendlebury Road, right into Leiscester Road, left into Kenyon Howden Road, Right into Montclair Road, right into Wood Road, into Roland Chapman Drive, right into Blamey Road, right into South Coast Road, Mangosuthu Highway.... Umlazi.
- (b) Clairwood Mangosuthu Highway, Old South Coast Road, South Coast Road, right into Sirdar Road, and return along South Coast Road, right into Mangosuthu Highway...Umlazi
 RESTRICTION: NO PICKING UP OF PASSENGERS WITHIN THE MONTCLAIR AREA FROM ENTERING PENDLEBURY ROAD UNTIL REACHING SOUTH COAST ROAD.

(vi) Jacobs:

(a). Mangosuthu Highway, M4 (Southern Freeway), Himalayas Road off-ramp, right into
Duranta Road, left into Lansdowne Road, right into Lerwick Road, left into Chamberlain
Road, left into Bluff Road, left into South Coast Road or return along some route to Umlazi.
(b). Jacobs via Werna- Mangosuthu Highway, South Coast Road, right into Himalayas Road, Continue along
Himalayas Road and continue as per route (a) above.

(vii) Bluff:

Mangosuthu Highway, M4 (Southern Freeway), Himalayas off-ramp into Services Road, right into Duranta Road, left into Tara Road, into Grays Inn Road, and proceed right into Tara Road, into Richarson Road, into Wesely Road left Into Lighthouse Road, left into Bluff Road (M16), and proceed to South Coast Road left into South Coast Road, right into Mangosuthu Highway and proceed to starting point as per the forward route in reverse.

CONDITIONS: NO PICKING UP OF PASSENGERS ALONG THE ROUTE OTHER THAN THOSE DESTINED FOR UMLAZI



LGKZNG26-2018-OCT

REGION: ALL

1) Application Number: APP0103816

3) Applicant: PM NZAMA ID NO. 7508140349080

Association: AMAOTI TAXI OWNERS ASSOCIATION

4) Applicant Address:

P.O BOX 60049 PHOENIX

KWAZULU-NATAL

4068

2)

5) Existing Licence Holder: NOT APPLICABLE

ID NO. NOT APPLICABLE

6) Existing Licence Holder Address:

Gazette Number: LGKZNG26-2018-OCT

NOT APPLICABLE

7) Type of application: NEW OPERATING LICENCE

Vehicle Type: MINIBUS TAXI

8) Operating Licence Number:

LGKZN1403001828

10) 1 X 9-16 (SEATED) + 0 (STANDING)

11) Region: GREATER NORTH

12.1 FROM ANY OF THE INNER CIRCLE POINTS / INFORMAL RANKS (AMAOTI), ON ROAD D403, (MFEKA'S KRAAL), ALONG D403, PASSING LANGALIBALELE SCHOOL, LEFT INTO MAIN ROAD 93, ALONG MR93, INTO KWAMASHU HIGHWAY (M25), INTO NORTH COAST ROAD (R102), ALONG NORTH COAST ROAD INTO UMGENI ROAD, LEFT INTO ARGYLE ROAD, RIGHT INTO BRICKHILL ROAD, INTO POINT ROAD, OFF-LOADING PASSENGERS ALONG POINT ROAD, TURN RIGHT INTO BAY TERRACE, RIGHT INTO STANGER STREET, LEFT INTO ORDNANCE ROAD, LEFT INTO SOLDIER'S WAY, RIGHT INTO QUEEN STREET, RIGHT INTO FIELD STREET - (AND PROCEED TO SOLDIER'S WAY TAXI RANK, OR, LEFT INTO LEOPOLD STREET, RIGHT INTO WARWICK AVENUE, INTO CENTENARY ROAD AND PROCEED TO CENTENARY ROAD TAXI RANK). AND RETURN TO AMAOTI ALONG ROUTE 1.5 TO 1.8.



LGKZNG26-2018-OCT

REGION: ALL

12.2 AMAOTO TO DURBAN

FROM ANY OF THE INNER CIRCLE POINTS/RANKS (INTERNAL) ON ROAD D403, (MFEKA'S KRAAL), ALONG D403 PASSING LANGALIBALELE SCHOOL, LEFT INTO MR93, INTO KWAMASHU HIGHWAY (M25), INTO NORTH COAST ROAD (R102), INTO UMGENI ROAD – (INTO SOLDIER'S WAY, RIGHT INTO QUEEN STREET, RIGHT INTO FIELD STREET AND PROCEED TO SOLDIER'S WAY TAXI RANK), OR RIGHT INTO LEOPOLD STREET, RIGHT INTO WARWICK AVENUE, INTO CENTENARY ROAD AND PROCEED TO CENTENARY ROAD TAXI RANK.

ALTERNATIVE ROUTE

ALONG THE ABOVE ROUTE INTO KWAMASHU HIGHWAY (M25), TURN RIGHT INTO THE ON-RAMP TO THE N2, LEFT INTO THE ON-RAMP TO THE N3, ALONG THE N3, INTO OLD DUTCH ROAD, - (LEFT INTO CENTENARY ROAD AND PROCEED TO CENTENARY ROAD TAXI RANK), OR (INTO ALICE STREET, RIGHT INTO SOLDIER'S WAY, RIGHT INTO SOLDIER'S WAY TAXI RANK).

ALTERNATIVE ROUTE

ALONG ROUTE (1) ABOVE, INTO KWAMASHU HIGHWAY (M25), TURN RIGHT INTO THE ON-RAMP TO THE N2, ALONG THE N2 – (TURN LEFT INTO THE OFF-RAMP TO INANDA ROAD (M21), INTO SEA COW LAKE ROAD, RIGHT INTO NORTH COAST ROAD, OR, TURN LEFT INTO THE OFF-RAMP TO INANDA ROAD (M21), ALONG THE OFF-RAMP, LEFT INTO UMGENI ROAD (M19), ALONG M19) – INTO UMGENI ROAD (R102), AND PROCEED TO SOLDIER'S WAY OR CENTENARY ROAD TAXI RANK USING ROUTE (1) ABOVE.

FROM OHLANGE CASH AND CARRY ON WESTHAM DRIVE, ALONG THE ROAD LEADING TO D403, - (RIGHT ALONG AND LEFT INTO D403, OR, FOLLOW THE ROAD WHICH GOES PASS OHLANGE HIGH SCHOOL ON THE SOUTH SIDE) – LEFT INTO MR93, INTO KWAMASHU HIGHWAY (M25), AND ALONG ANY OF THE ROUTES DETAILED ABOVE.

RETURN ROUTE:

DURBAN TO AMAOTI

FROM SOLDIER'S WAY TAXI RANK INTO FIELD STREET, INTO ALBERT STREET, INTO UMGENI ROAD, INTO NORTH COAST ROAD, INTO KWAMASHU HIGHWAY (M25), ALONG M25, INTO MAIN ROAD 93, ALONG MR93, TURN RIGHT INTO D403, ALONG D403 PASSING LANGALIBALELE SCHOOL, AND PROCEED TO ANY OF THE INNER CIRCLE POINTS OR INFORMAL RANKS ON ROAD D403 (MFEKA'S KRAAL). RESTRICTED FROM PICKING UP AT KWA LANGALIBALELE SCHOOL ON THE FORWARD JOURNEY AND FROM SETTING DOWN ON THE RETURN JOURNEY.

ALTERNATIVE ROUTE

FROM SOLDIER'S WAY TAXI RANK INTO FIELD STREET, LEFT INTO LEOPOLD STREET, ALONG LEOPOLD STREET, INTO CANONGATE ROAD, INTO THE N3 WESTERN FREEWAY, ALONG THE N3, LEFT INTO THE ON-RAMP TO THE N2, INTO N2, ALONG THE N2, LEFT INTO THE OFF-RAMP TO KWAMASHU HIGHWAY (MR25), INTO MR93, AND CONTINUE AS PER THE RETURN ROUTE 1 ABOVE. RETURN ROUTE

FROM CENTENARY ROAD TAXI RANK, RIGHT INTO MARKET ROAD Left into Alice Street, left into Albert Street, into Umgeni Road, into North Coast Road, into KwaMashu Highway (M25), into MR93 and continue as per the Return Route Alternative Return Route.

12.3 FROM ANY OF THE INNER CIRCLE POINTS / INFORMAL RANKS (AMAOTI) ON ROAD D403 (MFEKA'S KRAAL), ALONG ROAD D403, PASSING LANGALIBALELE SCHOOL, TURN LEFT INTO MAIN ROAD 93, INTO KWAMASHU HIGHWAY (M25), LEFT INTO THE ON-RAMP TO THE N2, LEFT ALONG THE N2, TURN LEFT INTO M41 OFF-RAMP, LEFT INTO METROPOLITAN ROUTE (M41), INTO MOUNT EDGECOMBE, OUTSIDE THE HOTEL AND RETURN.

12.4 AMAOTI TO VERULAM

FROM AMAOTI (INNER CIRCLE POINTS) ZWELISHA INFORMAL RANK, MFEKA'S KRAAL, ON ROAD D403, ALONG D403 PASSING LANGALIBALELE SCHOOL, LEFT INTO MAIN ROAD 92, ALONG MR93 INTO KWAMASHU HIGHWAY, LEFT INTO THE ON-TAMP TO THE PROVINCIAL ROAD (R102), ALONG R102, RIGHT INTO WICKS STREET, TURN LEFT INTO TODD STREET, RIGHT INTO IRELAND STREET AND PROCEED TO AN APPROVED TAXI RANK ON IRELAND STREET AND RETURN.



LGKZNG26-2018-OCT

REGION: ALL

12.5 AMAOTI TO UMHLANGA ROCKS

FROM ANY OF THE INNER CIRCLE POINTS / INFORMAL RANKS ON ROAD D403 (MFEKA'S KRAAL), ALONG D403, TURNING LEFT JOINING WESTHAM DRIVE, LEFT INTO LENHAM DRIVE, RIGHT INTO NORTHERN DRIVE, LEFT INTO PHOENIX HIGHWAY, ALONG PHOENIX HIGHWAY, TURNING RIGHT INTO THE ON-RAMP TO M41, ALONG M41, LEFT INTO THE OFF-RAMP TO UMHLANGA ROCKS DRIVE (M12), LEFT INTO UMHLANGA ROCKS DRIVE, ALONG M12, TURN RIGHT INTO LIGHTHOUSE ROAD, LEFT INTO TANAGER WAY AND PROCEED TO AN APPROVED TAXI RANK ON TANAGER WAY.

12.6 1. AMAOTI TO CROSS ROADS (KWAMASHU).

FROM AMAOTI (INNER CIRCLE POINTS), ALONG D403 PASS LANGALIBALELE SCHOOL, LEFT INTO MAIN ROAD 93, ALONG MR93, INTO KWAMASHU HIGHWAY (M25), TURN LEFT INTO THE OFF-RAMP TO MALANDELA ROAD / MR93 (CROSS ROADS) TAXI RANK AND RETURN ALONG THE SAME ROUTE.

RETURN ROUTE 4

4.2. KWAMASHU CROSS ROADS TO AMAOTI

FROM KWAMASHU CROSS ROADS TAXI RANK (CORNER OF MALANDELA ROAD / MR93), INTO MALANDELA ROAD, LEFT INTO THE ON-RAMP TO KWAMASHU HIGHWAY (M25), INTO MAIN ROAD 93, ALONG MAIN ROAD 93, TURN RIGHT INTO D403, ALONG D403, PASSING LANGALIBALELE SCHOOL AND PROCEED TO ANY OF THE INNER CIRCLE POINTS / INFORMAL RANKS ON ROAD D403 IN AMAOTI.



LGKZNG26-2018-OCT

REGION: ALL

Gazette Number: LGKZNG26-2018-OCT

1) Application Number: APP0103828

3) Applicant: TM ZWANE ID NO. 5703100980089

Association: MPUMALANGA AND DISTRICT TAXI

ASSOCIATION

4) Applicant Address:

D31 UNIT 4 NYAMBOSE ROAD MPUMALANGA HAMMERSDALE

3699

2)

5) Existing Licence Holder: BN ZWANE

ID NO. 5702105372086

6) Existing Licence Holder Address:

P O BOX 31 HAMMERSDALE HAMMERSDALE KWA-ZULU NATAL 3700

7) Type of application: DECEASED TRANSFER

8) Operating Licence Number:

LGKZN1503000221

10) 1 X 15 (SEATED) + 0 (STANDING)

11) Region: DURBAN WEST

9)

Vehicle Type: MINIBUS

12.1 MPUMALANGA – CAMPERDOWN.

INBOUND: FROM MPUMALANGA.

ROUTE: P385, N3, P418, CHURCH STREET, VR PLANK SQUARE TO CAMPERDOWN TAXI RANK – ADJACENT TO CAMPERDOWN STATION (KPC 0021).

OUTBOUND: FROM CAMPERDOWN TAXI RANK – ADJACENT TO CAMPERDOWN STATION (KPC0021) ROUTE: VR PLANK SQUARE, SHEPSTONE, BISHOP, P418, N3, P385 TO MPUMALANGA.

12.2 FROM MPUMALANGA TAXI RANK TO POINT WITHIN THE PROVINCE OF KZN ONLY.NO PICKING UP OR SETTING DOWN OF PASSENGERS EN ROUTE.

12.3 MPUMALANGA - PIETERMARITZBURG (VIA CHURCH STREET).

INBOUND: FROM MPUMALANGA, P385, N3, N3/P338 (UMLAAS ROAD) INTERCHANGE, N3, MARKET ROAD INTERCHANGE, N3, BHAMBATHA (GREYTOWN), CHURCH, MASUKWANA (EAST), BOOM STREET TO BOOM / RETIEF TAXI TERMINAL (KPC0013).

OUTBOUND: FROM BOOM / TAXI TERMINAL (KPC0013), BOOM STREET, MASUKWANA STREET (EAST), ECHO ROAD, ORTHMANN, N3, N3/P338 (UMLAAS ROAD), INTERCHANGE, N3, P385.

ALTERNATIVE - INBOUND

(A) P385, N3, P418, CHURCH STREET, VR PLANK SQUARE (CAMPERDOWN TAXI RANK KPX0021, VR PLANK SQUARE, SHEPSTONE, BISHOP, P418, N3 / P338 (UMLAAS ROAD) INTERCHANGE, N3, MARKET ROAD INTERCHANGE, N3, BHAMBATHA (GREYTOWN), CHURCH STREET, MASUKWANA (EAST), BOOM. (B) P385, N3, P418, CHURCH STREET, VR PLANK SQUARE (CAMPERDOWN TAXI RANK KPX 0021), VR PLANK SQUARE, SHEPSTONE, BISHOP, P418, N3 / P338 (UMLAAS ROAD), INTERCHANGE, N3, MARKET ROAD INTERCHANGE, N3, ARMITAGE, CHATTERTON, BOSHOFF, BOOM STREET, RETIEF STREET, PIETERMARITZ STREET, PINE STREET, BOOM STREET.

ALTERNATIVE - OUTBOUND,

(A) BOOM STREET, MASUKWANA (EAST), ECHO, ORTHMANN, N3, N3 / P338 (UMLAAS ROAD) INTERCHANGE, P418, CHURCH STREET, VR PLANK SQUARE, SHEPSTONE, BISHOP, P418, N3, P385.

RESTRICTIONS:

ALONG MARKET ROAD, OFF-RAMP TO MARKET ROAD, ON-RAMP, ONLY OFFLOADING OF PASSENGERS IS PERMITTED. THE LOADING OF PASSENGERS ALONG THIS SECTION OF THE ROUTE IS NOT PERMITTED.



LGKZNG26-2018-OCT

REGION: ALL

1) Application Number: APP0103835

Applicant: NBK NGWENYA ID NO. 6405315430087

3)

Association: ESTCOURT DISTRICT TAXI ASSOCIATION

5) Existing Licence Holder: NOT APPLICABLE

ID NO. NOT APPLICABLE

2) Gazette Number: LGKZNG26-2018-OCT

4) Applicant Address: P.O BOX 947 MOOI RIVER 3310

6) Existing Licence Holder Address:

NOT APPLICABLE

7) Type of application: NEW OPERATING LICENCE 8) Operating Licence Number: NOTAVAILABLE

9) Vehicle Type: MINIBUS 10) 1 X 13 (SEATED) + 0 (STANDING)

11) Region: UTHUKELA

12.1 15. ESCOURT TO DURBAN

FROM APPROVED TAXI RANK IN ESCOURT INTO ALEXANDRA STREET INTO ALBERT STREET, INTO DRUMMOND ROAD, INTO LORNE STREET, INTO R103, INTO N3, TURN LEFT INTO OLD DUTCH ROAD, TURN RIGHT INTO MARKET ROAD, TOWARDS WILLIAMS ROAD TURN RIGHT BEHIND ENGLISH MARKET COMPLEX, TO WARWICK AVENUE, INTO UNIVERSITY LANE, TURN RIGHT TO UNIVERSITY PARK TAXI RANK,

NO LOADING PASSENGERS ALONG THE WAY, OFFLOADING PASSENGERS AT RANK NO. 233 LOADING AND RETURN AS PER ROUTE 15.2.

15.1 ALTERNATIVE ROUTE

ON LEAVING THE N3, TURN LEFT TO BEREA SOUTH, TURN RIGHT INTO BOTANIC GARDENS, INTO BEREA ROAD, AND PROCEED ALONG BEREA ROAD, TURN LEFT TO UNIVERSITY PARK TAXI RANK, OFFLOADING PASSENGERS AT RANK NO 233.

15.2 RETURN JOURNEY

DEPART FROM RANK NO. 233, TURN RIGHT INTO WILLIS ROAD, TURN LEFT TO WARWICK AVENUE, TURN LEFT INTO COMMONAGE ROAD, INTO THE N3 AND PROCEED DIRECT INTO ESCOURT, ENTERING ALONG R103, AND THE REMAINDER OF THE FORWARD ROUTE IN REVERSE.

2)



GAZETTE

LGKZNG26-2018-OCT

REGION: ALL

Gazette Number: LGKZNG26-2018-OCT

1) **Application Number: APP0103876**

Applicant: QE KHUZWAYO 3) ID NO. 6301030421081

Association: SIQALOKUHLE TAXI ASSOCIATION

Applicant Address: 4)

> P O BOX754 **TOGAAT**

KWA-ZULU NATAL

4400

5) **Existing Licence Holder: VM KHUZWAYO**

ID NO. 5910105639087

6) **Existing Licence Holder Address:**

214 EKÜPHILENI HOUSE MAIN AND END STREET **JOHANNESBURG KWA-ZULU NATAL**

2001

7) Type of application: DECEASED TRANSFER AND NEW

OPERATING LICENCE

Vehicle Type: MINIBUS

1 X 13 (SEATED) + 0 (STANDING)

Operating Licence Number: LKNKZN0144714

11) Region: ILEMBE

12.1 **ROUTE 1**

9)

FROM BHAMSHELA TO TONGAAT

From Taxi Rank to R614, pass Nsuze Police Station picking up and dropping off, pass Qinisani School up to Fairbreeze Robot, turn right into R102 proceed to Tongaat with Main Road, turn right into Market Lane to Tongaat Taxi Rank.

10)

12.2 **ROUTE 2**

FROM TONGAAT TO STANGER

From Tongaat Taxi Rank on Market Lane, turn left into R102 Main Road, turn left into Chief Albert Luthuli Street, turn right into Balcom Street and proceed to Stanger Taxi Rank near Checkers Shopping Centre and from Stanger to Tongaat Taxi Rank along the same route.

12.3 **ROUTE 3**

TONGAAT TO VERULAM

From Tongaat Taxi Rank on Market Lane turn right to R102 Main Road,turn left into Vincent Dickson Street,turn left into Wick Street, left into Ireland Street and proceed to the Taxi Rank on Ireland Street and from Verulam to Tongaat Taxi rank along the same route.

12.4

TONGAAT TO WEWE

From Tongaat Taxi Rank on Market Lane turn left to R102 Main Road.turn left at Noordsburg Road,R614,pass Newtown, Sbhudu, Flying Lotus Depot, Mazibuko, Mary Grey, Msengeni to Wewe Taxi rank, return to Tongaat Taxi rank along the same route.

12.5 **ROUTE 5**

TONGAAT TO BALLITO

From Tongaat Taxi Rank on Market Lane turn left to the Main Road R102 turn left onto Watson Highway (M43) turn left on Leo Boyd Highway (M4) turn right into Ballito Drive (M4),left into Compensation Beach Road to Driefontein Taxi Rank .From Driefontein Taxi Rank along Compensation Beach Road right into Hawkins Road Ballito Drive (M4) across N2 left into R102 to Main Road Tonggat, right into Markewt Road to Tongaat Taxi Rank.

12.6 **ROUTE 6**

TONGAAT TO LA-MERCY

From Tongaat Taxi rank on Market lane turn left at Main Road (R102) right at watson Highway (M43)right at Genazzano Road, left at Dolphin Avenue, left at South Beach Road to Rank at LaMercy, Return along the same

12.7 ROUTE 9 FROM TONGAAT TAXI RANK TO BELVEDERE

On Market Lane turn right into Main Road R102 turn right into Dahlja Road to Station and proceed to Rank.

12.8 ROUTE 10 FROM TONGAAT TO BHAMSHELA

> On Market Lane turn left at robot to R102 Main Road turn left R614 take Noordsburg Road and proceed to Bhamshela Taxi Rank.



LGKZNG26-2018-OCT

REGION: ALL

12.9 | ROUTE 7

TONGAAT TO CHIBINI

From Tongaat Taxi Rank on Market Lane turn left into R102 Main Road turn left into Noodsburg Road (R614),pass Bhamshela Taxi rank turn right pass deda School and proceed to the Chibini Taxi rank and return along the same route.

12.10 ROUTE 9

TONGAAT TO PIETERMARITZBURG

From Tongaat Taxi Rank on Market Lane turn right onto Main Road (R102)into M41 turn South on the N2 turn wes on N3 take Church Street Off- Ranp into Pietermaritsburg along Church Street right into East Street, left into Pietermaritz Street (M80) to Pietermaritz Street taxi Rank,left into Church Street to N3 return along the same route.

12.11 ROUTE 11

TONGAAT TAXI RANK TO EMPANGENI

Tongaat Taxi rank on Market Lane turn left into R102 Main Road pass Gingindlovu pass Felixton to R34 turn left and proceed to the Empangeni Taxi rank near Boxer Supermarket and return along the same route.

12.12 ROUTE 12

CHIBINI TO TONGAAT

From Chibini Taxi rank Pass Qalakahle High School via Nambithane pass Bhamshela pass Nsuze Police Station pass KwaMazibuko proceeding with R614 to Fairbreeze turn right to R102 Main Road to Tongaat Taxi Rank and return along the same route.

12.13 ROUTE 13

BHAMSHELA TO KWA-MAPHUMULO

From Bhamshela Taxi rank Road R614 pass Nsuze Police Station left turn to Qinisani School cross the bridge to Umvoti T juction and turn towards Kwa-Maphumulo Taxi Rank return along the same route.

12.14 ROUTE 14

BHAMSHELA TO DALTON

R614 Road pass Glenside Fawn Leas straight to Dalton Taxi Rank AND RETURN ALONG THE SAME ROUTE.

12.15 ROUTE 0

CONDITIONS

- 1.PASSENGERS MAY BE PICKED UP AND/ OR SET DOWN ONLY AT DESIGNATED TAXI RANKS OR TAXI STOPS, WHICH SHALL EXCLUDE BUS STOPS.
- 2.ENTRY OR RANKING ON PRIVATE PROPETY IS NOT PERMITTED WITHOUT THE WRITTEN PERMISSION OF THE LANDLORD, A COPY OF WHICH MUST BE SUPPLIED TO THE BOARD.
- 3.WITHOUT HAVING ENTERED INTO AN AGREEMENT WITH OTHER OPERATORS ON A COMMOM ROUTE AS CONTEMPLATED BY SECTION 88(2)(B) OF ACT 22 OF 2000 THE PICKING UP OR SETTING DOWN OF PASSENGERS ON SUCH ROUTE IS NOT PERMITTED. A COPY OF SUCH AGREEMENT MUST BE SUPPLIED TO THE BOARD.
- 4.AT RANKS WHETHER ON-STREET OR OFF-STREET ONLY THE TAXIS THAT CAN BE ACCOMADATED IN THE DERMATED AREA MAY OCCUPY THE RANK.EXCESS VEHICLES MUST HOLD ELSEWHERE.

12.16 ROUTE 15

TONGAAT TO UMVOTI

FronTongaat Taxi Rank on Market Lane turn left into R102 Main Road turn left Noodsburg Road R614 turn right KwaMazibuko pass Qinisani High School straight and cross the bridge proceed to Umvoti Taxi Rank return along the same route

2)

3)



GAZETTE

LGKZNG26-2018-OCT

REGION: ALL

1) Application Number: APP0103888

Applicant: MM KHATHI ID NO. 6404205392085

Association: CLERMONT AND KWADABEKA TAXI

OWNERS ASS.

4) Applicant Address:

24 LOUIS WALTERS NEW GERMANY KWAZULU-NATAL

3610

5) Existing Licence Holder: NOT APPLICABLE

ID NO. NOT APPLICABLE

6) Existing Licence Holder Address:

NOT APPLICABLE

7) Type of application: NEW OPERATING LICENCE

8) Operating Licence Number: LKNKZN019616

Gazette Number: LGKZNG26-2018-OCT

9) Vehicle Type: MINIBUS TAXI

10) 1 X 9-16 (SEATED) + 0 (STANDING)

11) Region: DURBAN WEST

12.1 Route 2 B

Kwa-Dabeka A to Durban and return

From Kwa-dabeka A Taxi Rank, passing KK Hostel turn left into North Road, turn right into 3rd Avenue join Dinkelman Road, joining Otto Volek Road, join Stapleton Road, join M13, join N3 turn right into Western Freeway, turn right into Grey Street turn left into West Street, turn left into Aliwal Street, turn left into Pine Street, turn right into Russel Street, turn left into Leopold Street, to City market, University Avenue turn right into Rank No. 231 Warwick Avenue and return with Warwick Avenue turn left into Cannongate Road along N3 off ramp and using the same route in the opposite direction and proceed to Kwa-Dabeka "A" Taxi Rank.

12.2 Route 8 B

Clermont to Durban and return

From Clermont Taxi Rank turn right into Clermont Road turn left into Otto Volek Road join Stapleton Road, turn right into M13 join N3, Western Free Way turn right into Grey Street turn left into West Street turn left into Aliwal Street turn left into Pine Street, turn right into Russel Street, turn left into Leopold, join Market Street, University Avenue turn right into Rank No. 231 Warwick Avenue and return with Warwick Avenue turn left into Cannongate Road into N3 off ramp and use same route to Clermont Taxi Rank.

12.3 Route 9 B

Clermont to Pinetown and return

From Clermont Taxi Rank urn right into Clermont Road join Posselt road join Shepstone Road, turn right into Crompton Street, turn right into Union lane, turn left into Glenugie Road join Moodie, turn right into Hill Street into Hill Street Taxi Rank and return with Hill Street turn left into Moodie Street join Glenugie Road turn right into Laught Street, turnleft into Crompton Street, turn left into Shepstone Road join Polsselt Road Clermont Road join Clermont Road turn right into North to Clermont Taxi Rank.

12.4 Route 10 B

Clermont to Westmead and return

From Clermont Taxi Rank turn right into Clermont Road join Posselt Road Shepstone road, turn right into Crompton Street turn right into Laught Street turn left into Glenugie Road, turn left into Old Main Road, join Richmond Road, turn right into Trafford road join Goodwood Road, turn left into Mahogany Road a to a designated Taxi Stop and return along the same route to Clermont Taxi Rank. (ii)Clermont to Westmead/Metrofile and return

From Clermont Taxi Rank turn right into Clermont Road join Posselt Road join Shepstone Road turn right into Crompton Street turn right into Laught Street turn left into Glenugie Road turn right into Old Main Road join Richmond Road turn right into Trafford Road join Hillclimb Road to Monza Road to a designated Taxi Stop and return to Clermont Taxi Rank along the same route. (iii) Clermont to Westmead/Bakery and return From Clermont Taxi Rank turn right into Clermont Road join Posselt Road join Shepstone Road turn right into Crompton Street turn right into Laught Street turn left into Glenugie Road turn right into Old Main Road join Richmond Road turn right into Alexander Road turn left to Malcolm Road turn right into Circuit Road turn right into Clark Road turn left into Alexander Road to a deignated Taxi Stop and return along the same route to Clermont Taxi Rank.



LGKZNG26-2018-OCT

REGION: ALL

12.5 Route 8 A

Clermont to Durban and return

From Clermont Taxi Rank turn right into Clermont Road, join Posselt Road,turn left into Otto Volek Road Join Stapleton Road, turn right into M13 join N3,Western Free Way, turn right into Grey Street,turn left into West Street,turn left into Aliwal Street,turn left into Pine Street,turn right into Russel Street, turn left into Leopold Street, join Market Street,University Avenue turn right into Rank No.231 Warwick Avenue and return with Warwick Avenue,turn left into Cannongate Road onto N3 off Ramp and use same route to Clermont Taxi Rank.

12.6 Route 9 A

Clermont to Pinetown and return

From Clermont Taxi Rank turn right into Clermont Road join Posselt Road join Shepstone Road,turn right into Crompton Street,turn right into Union Lane, turn left into Glenugie Road join Moodie Street,turn right into Hill Street into Hill Street Taxi Rank ans return with Hill Street turn left into Moodie Street join Glenugie Road,turn right into Lauth Street,turn left into Crompton Street,turn left into shepstone Road join Posselt Road join Clermont Road turn right into North Road to Clermont Taxi Rank

12.7 Route 10 A

(i)Clermont to Westmead and return

From Clermont Taxi Rank turn into Clermont Road join Posselt Road join Shepstone Road,turn right into Crompton Street,turn right into Laught Street,turn left into Glenugie Road,turn left into Old Main Road,join Richmond Road,turn right into Trafford Road join Goodwood Road,turn left into Mahogany Road a to a designated Taxi Stop and return along the same route to Clermont Taxi Rank.

(ii) Clermont to Westmead/Metrofile and Return

From Clermont Taxi Rank turn right into Clermont Road join Posselt Road join Shepstone Road,turn right into Crompton Street, turn right into Lauth Street,turn left into Glenugie Road,turn right into Old Main Road join Richmond Road,turn right into Trafford Road join Hillclimb Road to Monza to a designated Taxi Stop and return to Clermont Taxi Rank along the same route.

(iii) Clermont to Westmead/bakery and return

From Clermont Taxi Rank turn right into Clermont Road join Posselt Road Shepstone Road, turn right into Crompton Street, turn right into Lauth Street, turn left into Glenugie Road turn right into Old Main Road join Richmond Road, turn right into Alexander Road, turn left to Malcolm Road, turn right into Circuit Road, turn right into Clark Road, turn left into Alexander Road to a designated Taxi Stop and return along the same route to Clermont Taxi Rank.

12.8 Route 0

CONDITIONS GENERAL CONDITIONS APPLICABLE TO ALL ROUTES:

1).PASSENGERS MAY BE PICKED UP AND/OR SET DOWN ONLY AT DESIGNATED TAXI RANKS OR TAXI STOPS, WHICH SHALL EXCLUDE BUS STOPS.

2)ON THE INBOUND TRIP TO DURBAN, NO PASSENGERS MAY BE PICKED UPEN ROUTE FROM ENTERING THE N3, UNTIL REACHING UNIVERSITY AVENUE TAXI RANK NO.231

3)ON THE TRIP TO MOLWENI WYEBANK, NO PASSENGERS MAY BE SET DOWN UNTIL REACHING M13. 4)ENTRY OR RANKING ON PRIVATE PROPERTY IS NOT PERMITTED WITHOUT THE WRITTEN PERMISSION OF THE LANDLORD, A COPY OF WHICH MUST BE SUPPLIED TO THE BOARD. 5)WITHOUT HAVING ENTERED INTO AN AGREEMENT WITH OTHER OPERATORS ON A COMMON ROUTE, AS CONTEMPLATED BY SECTION 88(2) OF ACT 2000, THE PICKING UP OR SETTING OF PASSENGERS ON SUCH AGREEMENT MUST BE SUPPLIED TO THE BOARD.

6)AT RANKS, WHETHER ON-STREET OR OFF-STREET, ONLY THE TAXIS THAT CAN BE ACCOMADATED IN THE DEMARCATED AREA MAY OCCUPY THE RANK. EXCESS VEHICLES MUST HOLD ELSEWHERE. 7)RANK PERMITS OR LETTERS OF AUTHORITY MUST BE PRODUCED IN RESPECT OF ALL RANKS IN MUNICIPAL AREAS, IN PARTICULAR MAJOR TOWNS AND CITIES AND IN PARTICULAR INTERPROVINCIAL DESTINATIONS.

8)THE ALLOCATION OF ANY ROUTE OR PORTION OF ROUTE IS SUBJECT TO THE CONDITION THAT IT HAS BEEN APPROVED AND ALLOCATED IN GOOD FAITH AND THAT SUCH ROUTE WILL BE INVALID SHOULD IT TRANSPIRE THAT THE ROUTE OR PORTION THERE OF WILL,OR HAS CAUSED CONFLICT DUE TO IT HAVING BEEN APPROVED BASED ON INCORRECT OR FALSE INFORMATION SUPPLIED TO THE BOARD OR AS RESULT OF AN ERROR.IN SUCH INSTANCE THE OPERATING LICENCE MUST BE RETURNED TO THE BOARD FOR CORRECTION.

9)THE VEHICLE MUST BE COVERED BY MOTOR VEHICLE INSURANCE AS WELL AS PERSONAL LIABILITY INSURANCE.



LGKZNG26-2018-OCT

REGION: ALL

12.9 ROUTE11.B

DURBAN TO PINETOWN AND RETURN

From Rank No. 231 taking Cannongate Road Off-Ramp, join N3, to join M13 to join Underwood Road turn into Cavershame turn left into Railway Street turn left into Hill Street and into Hill Street Taxi Rank and return along the same route in reverse

12.10 ROUTE 12B

DURBAN TO WESTVILLE PRISON AND RETURN

University Avenue Taxi Rank into Warwick Avenue, left into Cannongate Road, into Western Freeway (N3) left into Off- Ramp to Spine Road along Spine Road, right into Spine Road Ext. Leading to the Westville Prison . From Westville Prison turn left into Spine Road, turn to N3, join Western Free Way, turn right to Market Street, University Avenue turn right to Rank No.231 Warwick Avenue.

No Picking up or setting down of passengers at Pavilion Shopping Centre or along Spine Road

SPECIFIC CONDITIONS APPLICABLE TO ROUTE 12

THAT ROUTE 12 BE ALLOCATED ONLY TO THOSE MEMBERS WHO HAVE APPLIED FOR IT AS CONSIDERED BY THE BOARD ON 20/11/2003 LIMITED TO 20 VEHICLES ONLY

2)

4)



GAZETTE

LGKZNG26-2018-OCT

REGION: ALL

1) **Application Number: APP0103893**

Applicant: KA CELE 3) ID NO. 5204150717083

Association: UMNGENI TAXI ASSOCIATION

Existing Licence Holder: NOT APPLICABLE

ID NO. NOT APPLICABLE

Existing Licence Holder Address: 6)

NOT APPLICABLE

Applicant Address:

P O BOX 682

4180

SCOTTBURGH KWAZULU NATAL

Type of application: NEW OPERATING LICENCE 7)

Vehicle Type: MINIBUS 11) Region: DURBAN CENTRAL

8) **Operating Licence Number: NOTAVAILABLE**

Gazette Number: LGKZNG26-2018-OCT

10) 1 X 14 (SEATED) + 0 (STANDING)

12.1 RETURN JOURNEY:

> FROM KOZI PLACE, LEFT INTO INTERSITE AVENUE, LEFT INTO UMGENI ROAD, INTO SOLDIERS WAY, RIGHT INTO QUEEN STREET, RIGHT INTO RUSSEL STREET, LEFT INTO LEOPOLD STREET, RIGHT INTO WARWICK AVENUE, RIGHT INTO ALICE STREET, RIGHT INTO MARKET ROAD, AND PROCEED TO THE TAXI RANK ON MARKET ROAD.

12.2 FOWARD JOURNEY:

> MARKET ROAD, RIGHT INTO LEOPOLD STREET, RIGHT INTO WARWICK AVENUE, RIGHT INTO ALICE STREET, LEFT INTO ALBERT STREET, INTO UMGENI ROAD, INTO NORTH COAST ROAD, RIGHT INTO OLD NORTH COAST ROAD AND RETURN.

12.3 FORWARD JOURNEY: START-MARKET ROAD

> RIGHT INTO LEOPOLD STREET, RIGHT INTO WARWICK AVENUE, RIGHT INTO ALICE STREET, LEFT INTO ALBERT STREET, INTO UMNGENI ROAD, RIGHT INTO INTERSITE AVENUE, RIGHT INTO KOZI PLACE AND RETURN.

12.4 RETURN JOURNEY:

> OLD NORTH COAST ROAD, LEFT INTO NORTH COAST ROAD, INTO UMGENI ROAD, INTO SOLDIERS WAY, RIGHT INTO QUEEN STREET, RIGHT INTO RUSSEL STREET, LEFT INTO LEOPOLD STREET, RIGHT INTO WARWICK AVENUE RIGHT INTO ALICE STREET, RIGHT INTO MARKET ROAD, AND PROCEED TO THE TAXI RANK ON MARKET ROAD.

3)



GAZETTE

LGKZNG26-2018-OCT

REGION: ALL

1) Application Number: APP0103896

Applicant: G NAICKER ID NO. 5508155122085

Association: UMZINTO TAXI OWNERS ASSOCIATION

2) Gazette Number: LGKZNG26-2018-OCT

4) Applicant Address: P O BOX 338 UMZINTO KWAZULU-NATAL

4200

5) Existing Licence Holder: NOT APPLICABLE

ID NO. NOT APPLICABLE

6) Existing Licence Holder Address:

NOT APPLICABLE

KWA-ZULU NATAL

7) Type of application: NEW OPERATING LICENCE

8) Operating Licence Number: LKNKZN0115508

9) Vehicle Type: MINIBUS TAXI 10) 1 X 9-16 (SEATED) + 0 (STANDING)

11) Region: UGU-OGWINI

12.1 1. UMZINTO TO DURBAN (FORWARD JOURNEY)

Depart from Umzinto Taxi Rank, turn left into Umzinto Old Main Road, turn left into Park Rynie – Umzinto Road, turn left into R6129 (Park Rynie iXopo Road), turn left into R104, then into N2 Freeway North Bound, turn left into Joyner Road, turn right into Jeffels Road, drop off point at the intersection of Prospection Road, turn right into Old South Coast Road, turn left into Prince Mcwayizeni Drice, drop off point Ezimbuzini Taxi Rank, proceed along Prince Mcwayizeni Drive, turn right into Mangosuthu Highway, drop off point at the Umlazi Tehuis Hotel Entrance, proceed along South Coast Road, drop off point at S.J.Smith Hostel Entrance, proceed along the South Coast, drop off point at Merebank Railway Station, proceed along South Coast Road, then turn left into Edwin Swales VC Drive, proceed to Umbilo Road drop off point at King Edward Entrance, proceed along Umbilo Road then turn right into Gale Street, turn left into Warwick Avenue, turn right into the Rank NO 2900-293 and off load passengers

(RETURN JOURNEY)

Depart from the taxi rank 290-293 Warwick Avenue, Durban, turn left into West Street, turn right into Park Street at the intersection with Smith Street, turn right into Southern Freeway (M4), left into the N2 South Bound, proceed straight, turn left into the R100, turn right into R120, drop off point at the GJ Crookes Hospital Entrance, proclong the R102, turn right into R612, drop off and pick up at Umzinto Prison Entrance, turn right into Park Rynie Umzinto road, turn right into Umzinto Old Main Road, turn right into Umzinto Taxi Rank and off load the passengers.

12.2 2. UMZINTO TO GHANDINAGER & RETURN:

Depart from Umzinto Taxi Rank, turn right into Umzinto Old Main Road (P197/1) turn left into unnamed Road to Riverside Park. Drop of and pick up at the parking area along the unnamed Road at Riverside Park. Turn right back into unnamed Road and turn left into Old Main Road P197/1 drop off and pick up at Temple Road turn off along the same Old Main Road, drop off and pick up at Hazelwood Store proceed along Old Main Road turn right into Flamingo Road leading to Ghandinager Township drop off and pick up at the intersection of Nightingale Road drop off and pick up at intersection of Falcon Road drop off and pick up at intersection of Falcon Road drop off and pick up at the intersection of Falcon Road, turn left into Nightingale Road, turn right into Flamingo Road , drop off and pick at the intersection of Flamingo and P197/1 (Umzinto Old Main Road) turn left into P197/1 drop off and pick up at Hazelwood Store, drop off and pick Temple Road proceed along Old Main Road P197/1 drop off and pick up at turn off to Riverside Park proceed along the same road and turn left into Umzinto taxi Rank and drop passengers. (PICK UPS ARE SUBJECT TO CONDITION 3 BELOW)



LGKZNG26-2018-OCT

REGION: ALL

4. UMZINTO TO MALANGENI AREA (FORWARD JOURNEY)

Depart from the Umzinto Taxi Rank, turn left into the Umzinto Old Main Road, drop off and pick up passengers at Standard and First National Banks, turn left into Esperanza Sezela Road, drop and pick up passengers at Umzinto Station, proceed along the same road, drop and pick up passengers at Esperanza Old Mill, drop and pick up passengers at Drift Store, proceed along the same road, drop and pick up passengers at D13 intersection (Plangweni), proceed along the same road, drop and pick up passengers at Ezimangweni, drop off and pick up passengers at Beneva intersection, drop and pick up passengers at Amahlubi Store (KwaHlanti), drop off and pick up passengers at Kwajiji Intersection, drop and pick up passengers at Ndlovini, drop off and pick up passengers at Glibeni intersection, drop off and pick up passengers at Shabalala point, proceed along the same road, drop and pick up at N2 on ramp, proceed into R102 road, drop off at N2 Sezela off-ramp, proceed along R102, drop off and pick up passengers at Old Sezela Road Intersection, drop off and pick up at the D13 Road Intersection, turn left into D13. Drop off and pick up at KwaShange Loading Zone, proceed along D13 Road, drop off and pick up at Nkombo intersection then turn right into an unnamed road, proceed along the same road, drop off and pick up at KwaMngoma turn right into D13 Road. Proceed along the same Road, pick up and drop off at Mhangamkhulu School. Proceed along D13 Road until the intersection with Esperanza Sezela Road, cross over to the unnamed Road. Drop off and pick up at KwaThusi, drop off and pick up at Mngqubuzeni Circle, proceed along the unnamed Road. Drop off and pick up at KwaMasithela, turn left into Beneva Compound, drop off and pick up at Magundenyana, drop off and pick up at KwaMthiyane. Proceed along the unnamed Road until Beneva Esparanza Sezela Road intersection, turn left into Esperanza Sezela Road, drop off and pick up at Ezimangweni. Drop off and pick up at Plangweni and Esperanza Sezela Road intersection (Plangweni), drop off and pick up at Echibini, drop off and pick up at Drift Store turn off. Proceed along the same Road, drop off and pick up at Esperanza Ld Sugar Mill, dropp off and pick up at Somkhandi Hospital. Drop off and pick up at Umzinto Station, turn right into Umzinto Old Main Road, drop off and pick up at Standard Bank and First National Bank. Drop off and pick up at Kismet Trading Store, drop off and pick up at Curry Bar, drop off ad pick up at Checkout. Proceed along the same Road then turn right into Umzinto Taxi Rank.

(PICK UP ARE SUBJECT TO CONDITION 3 BELOW)

12.4 5. UMZINTO TO KELSO STATION (FORWARD JOURNEY)

Depart from Umzinto Taxi Rank, turn left Umzinto Old Main Road, turn left into Esperanza Sezela Road proceed, turn left into D13 Road, proceed, turn left into R102, drop off and pick up at Selbourne Hotel Golf Club, drop and pick up at Umdoni Park entrance, proceed at Tea Garden, drop off and pick up at Aires Nursery turn off, proceed along R102, drop off and pick up at Kelso Clinic Shelter, proceed and turn right into Kelso Station Road, drop off and pick up at the Station, proceed along the same Road at Happy Wanderers Caravan Park Circle, drop off and pick up passengers, turn back along Station Road, turn right into R102, drop off and pick up at Abrams Farm, turn off, proceed along R102, drop off and pick up at Ellingham Estate Holiday Resort, proceed, drop off and pick up at Halfway Service Station, proceed right into R612, proceed straight to Park Rynie Station, drop off and pick up passengers

(RETURN JOURNEY)

Depart from Park Rynie Station, turn left into R612, drop off and pick up passengers, at Park Rynie Service Station, turn left into R102, drop off and pick up passengers at Abrams Farms, proceed along R102, drop off and pick up passengers at Kelso Station Road, turn off proceed along R102, drop off and pick up passengers at the Clinic Shelter, drop off and pick up passengers at Pennington Tea Gardens, turn off, proceed, turn right into D13 Road, drop off and pick up passegers at Nkombo point, proceed along D13 Road, at Intersection, turn right into Sezela Esperanza Road, turn right again into Old Main Road Umzinto and turn right into Umzinto Taxi Rank



LGKZNG26-2018-OCT

REGION: ALL

12.5 6. UMZINTO TO SHAYAMOYA

(FORWARD JOURNEY)

Depart from the Umzinto Taxi Rank, turn left at the Umzinto Main Road, turn left to Town Board, proceed to Shayamoya along Umzinto Road, off load at the Township and return.

(RETURN JOURNEY)

Depart from Shayamoya Township, pick up at Passenger, turn left to Town Board, off load passengers, turn right and off load at Kwik Fit, off load at Kismet, off load at Adams Store, proceed to Umzinto and off load at Umzinto Taxi Rank and off load passengers

12.6 9. UMZINTO TO PORT SHEPSTONE

(FORWARD JOURNEY)

From Umzinto Taxi Rank, turn left into Old Main Road, turn left into Esperanza to Sezela Road, turn right to (N2) South Boundary, turn left into R102, drop off only at Hibberdene along R102, drop off only, at the intersection of R102 Pairview Mission Umzumbe Road, drop off only at the intersection of R102 and Umzumbe Station Road, drop off Melville Road intersection and R102, drop off only at South Port, turn off along R102, drop off only at the Sea Park along R102, turn right into Akien Street, turn left into Nelson Mandela Drive, turn right into Ryder Road, proceed into the Rank, offload and pick up

(RETURN JOURNEY)

From Port Shepstone Taxi Rank, into Ryder Road, turn left into Shepstone Street, turn right into Reynold Street, turn right into Colley Street, turn left into Bazley Street, left again into R102, turn right again in N2 Freeway North Boundary, turn left into Esperanza Sezela Raod, drop of at Burton intersection of Esperanza Sezela and R102, drop off at Kwa Nyuswa at Shabalala, drop off at Glibheni drop off at Kwajiji junction, turn right into Umzinto Old Main Road, turn right into Umzinto Taxi Rank and off load passengers

12.7 10. UMZINTO TO SCOTTBURGH & RETURN:

Depart from Umzinto Taxi rank, turn left into Umzinto Old Main Road, turn left into Umzinto Park Rynie Road, drop off and pick up at Umzinto Secondary School point, turn left into Court Road drop off and pick up at OK Food Market proced and turn left into R612 drop off and pick up at Umzinto Prision, Proceed along R612 pick up and drop off at Kwamelhloentombi point, proceed pick up and drop off at kwa Smith turn off, proceed pick up and drop off at Ellingham Estates turn off. Proceed along R612, pick up and drop off at Penny Road (Park Hill Garage) proceed along the same road pick up and drop off at Karims Lane, pick up and drop off at Home Affairs turn off, drop off and pick up at Café Erica and Total Garage point, drop off and pick up at Railway Station, drop off and pick up at Convent Road turn off, proceed along First Street Park rynie turn left into Main Street, Beach Road, drop off and pick at the Pillay Market, proceed along Main Street at the intersection turn right into R102 drop off and pick up at Montana Point, proceed along R102 drop off at Scottburgh Mallturn off, drop off and pick up at GJ Crookes Hospital, proceed on the same road into Scottburgh Taxi Rank. (PICK UP ARE SUBJECT TO CONDITION 3 BELOW)



LGKZNG26-2018-OCT

REGION: ALL

11. UMZINTO TO DUMISA (FORWARD JOURNEY)

Depart from Umzinto Taxi Rank, turn right into Umzinto Old Main, turn left into Riverside Park, drop off and pick up passengers at the Parking Area, proceed to the Umzinto Old Main Road and turn left, along the Main Road, drop off and pick up passengers at Temple Road, drop off and pick up passengers at Hazelwood Store, proceed along the Old Main Road, turn left into D153 Road, proceed along the D153 Road, then drop off and pick up at Karims, proceed along D153 Road, drop off and pick up at Oqalweni, proceed along the D153 Road then drop off and pick up passengers at Godeni, drop off and pick up passengers at Kwa Makhanya, proceed along the same D153, drop off and pick up at Kwa Ngcobo, proceed on the same road, drop off and pick up at Kwantobela Store, drop off and pick up passengers at KwaMvubu Esiqiwini, proceed along the same Road, drop and pick up passengers at KwaDumisa Eringinl (FORWARD JOURNEY)

Pick up and drop off passengers at kwaDumisa Eringini, proceed along D153 Road, pick up and drop at kwaMbulu Esiqiwini, proceed along the same road, pick up and drop off passengers at kwaNtobela Store proceed, pick up and drop off passengers at kwaNgcobo Store, proceed along the same road, pick up and drop off passengers at Ediphwini Rank, proceed along the same road, pick up and drop off passengers at kwaMakhanya, proceed pick up and drop off passengers at kwaMakhanya, proceed pick up and drop off passengers at kwaMakhanya, proceed pick up and drop off passengers at Karims, proceed along the same road (D153), turn right into Umzinto Old Main Road, pick up and drop off passengers at Hazelwood Store, proceed along the same road, pick up and drop off passengers at Temple Road, proceed along the Old Main Road, turn right into Riverside Park parking area, drop off and pick up passengers and return into Umzinto Old Main Road, turn left into Umzinto Taxi Rank.

(PICK UP ARE SUBJECT TO CONDITION 3 BELOW)

12.9 12. UMZINTO TO IFAFA BEACH.

From Umzinto taxi rank turn left into old main road Umzinto. From intersection turn left Esperanza Sezela road turn right to R102. Drop off or pick up Burton intersection drop off pick up drop off on pick up kwa Magwaza Jiji intersection and R102 proceed along R102 drop off or pick up kwa Mahlokohloko compound pick up or drop off at intersection of R102 and P560 road (Bazley road) drop off or pick up at intersectionP560 and Lagoon drive. Turn right into Lagoon drive drop off or pick up at intersection Of Waterwood Holiday Cottages Entrance drop off Bazley Beach Caravan Camping Resort.

RETURN

Return along Lagoon Drive drop off and pick up Waterwood Cottages drop off or pick up P560 Lagoon Drive turn left into P560 drop off or pick up at the intersection of P560 and R102 (Kingsdale) turn left into R102 drop off or pick up at the Banana Farm entrance. Return along R102 drop off and pick up at kwa Mahlokohloko compound proceed along R102 drop off or pick up kwa Burton intersection turn left to Esperanza Sezela road drop off and pick up kwa Nyuswa drop off and pick up at Ndlovini drop off pick up kwa Jiji junction drop off and pick up KwaHlanti drop off and pick up at Beneva intersection drop off and pick up Echibini drop off and pick up at Esperanza Drift store turn off drop off and pick up Umzinto Railway Station drop off at Umzinto Motor Garage and pick up turn right to Umzinto Old Main Road at FNB drop off and pick up proceed along main road pick up and drop off Umzinto Town Board proceed along Main road drop off at Quick Fitt or pick up drop off or pick up at Kismet Trading Store pick up or drop off at Adams Drop off, or pick up at Curry Bar drop off or pick up at Checkout proceed along Main Road turn right into the Taxi Rank. (PICK UP ARE SUBJECT TO CONDITION 3 BELOW)



LGKZNG26-2018-OCT

REGION: ALL

Gazette Number: LGKZNG26-2018-OCT

1) Application Number: APP0103899

3) Applicant: MC NTULI ID NO. 5104035599088

Association: OSIZWENI UTRECHT B.TAXI

ASSOCIATION

4) Applicant Address:

P O BOX 60390 INQAYIZIVELE NEWCASTLE

295

2)

8)

5) Existing Licence Holder: NOT APPLICABLE

ID NO. NOT APPLICABLE

6) Existing Licence Holder Address:

NOT APPLICABLE

7) Type of application: NEW OPERATING LICENCE

Operating Licence Number: LGKZN0103000203

9) Vehicle Type: MINIBUS

10) 1 X 15 (SEATED) + 0 (STANDING)

11) Region: AMAJUBA

12.1 FROM GROOTGELUK SCHOOL, TURN LEFT ONTO P209 ROAD, ONTO P296 STREET; TURN LEFT INTO MR483, LEFT INTO N11 ROAD, RIGHT INTO ALLEN STREET, LEFT INTO KIRKLAND STREET, RIGHT INTO VOORTREKKER STREET, RIGHT TO TERMINUS STREET TAXI RANK NEWCASTLE AND RETURN.

12.2 FROM OSIZWENI TOWNSHIP ALL UNITS TO MADADENI TOWNSHIP ALL SECTIONS AND RETURN.



LGKZNG26-2018-OCT

REGION: ALL

1) Application Number: APP0103903

Applicant: MA SADACK ID NO. 6610245195086

3)

Association: CHATSWORTH MINIBUS ASSOCIATION

2) Gazette Number: LGKZNG26-2018-OCT

4) Applicant Address: 174 ROAD 701 CHATSWORTH

DURBAN KWA-ZULU NATAL

4092

8)

5) Existing Licence Holder: NOT APPLICABLE

ID NO. NOT APPLICABLE

6) Existing Licence Holder Address:

NOT APPLICABLE

7) Type of application: NEW OPERATING LICENCE

Operating Licence Number: LGKZN1203001200

LGRZIV1203001200

9) Vehicle Type: MINIBUS11) Region: NINGIZMU 2

10) 1 X 13 (SEATED) + 0 (STANDING)

12.1 FROM PRIVATE RANKING FACILITIES: CHECKERS CENTRE IN JOYHURST STREET TO SHALLCROSS RIDGE CENTRE IN LINK ROAD, TURN RIGHT INTO JOYHURST STREET, TURN RIGHT INTO CHATSWORTH CIRCLE, LEFT INTO CROFTDENE DRIVE, RIGHT INTO MONTDENE DRIVE, LEFT INTO ROAD 702, LEFT INTO ROAD 701, RIGHT INTO ROAD 751, RIGHT INTO MOORTON DRIVE, LEFT INTO ARENA PARK DRIVE, DIRECT TO MOORCROSS DRIVE, RIGHT INTO CROSSMOOR DRIVE, LEFT INTO MOORCROSS DRIVE, RIGHT INTO LINK ROAD, UP UNTIL SHALLCROSS RIDGE CENTRE AND RETURN ALONG THE SAME ROUTE TO CHECKERS CENTRE IN JOYHURST STREET.

12.2 CHECKERS CENTRE IN JOYHURST STREET IN CHATSWORTH, TO DURBAN:

FROM CHECKERS CENTRE IN JOYHURST STREET, CHATSWORTH, RIGHT INTO MAIN STREET, LEFT INTO CHATSDENE STREET, RIGHT INTO FLORENCE NIGHTINGALE DRIVE, LEFT INTO HIGGINSON HIGHWAY, RIGHT INTO CROSSMOOR DRIVE, LEFT INTO MOORCROSS DRIVE, LEFT INTO ROAD 1124 UP UNTIL THE CORNER WITH KLAARWATER DRIVE, AND RETURN ALONG ROAD 1124, LEFT INTO MOORCROSS DRIVE, INTO ARENA PARK DRIVE, RIGHT INTO MOORTON DRIVE, LEFT INTO ROAD 751, LEFT INTO ROAD 701, RIGHT INTO 702, RIGHT INTO ROAD 502, LEFT INTO ROAD 501, RIGHT INTO ARENA PARK DRIVE, LEFT INTO CHATSWORTH CIRCLE, RIGHT INTO MAIN STREET, INTO ROAD 301, RIGHT INTO WOODHURST DRIVE, INTO COLLIER AVENUE, RIGHT INTO CHATSWORTH MAIN ROAD, INTO PELICAN DRIVE, LEFT INTO HAVENSIDE DRIVE, RIGHT INTO IMPALA DRIVE, RIGHT INTO HIGGINSON HIGHWAY, INTO GRIMBYS ROAD, LEFT INTO SOUTH COAST ROAD, RIGHT INTO SOUTHERN FREEWAY, LEFT INTO MOORE ROAD, RIGHT INTO WARWICK AVENUE, RIGHT INTO ALICE STREET, RIGHT INTO SOLDIERS WAY, RIGHT INTO PINE STREET RANK NO. 84 OR ALTERNATIVELY INTO ALBERT STREET, THEN LEFT INTO PRINCE EDWARD STREET INTO RANK 116 AND RETURN ALONG PRINCE ALFRED, INTO SMITH STREET, INTO SOUTHERN FREEWAY AND RETURN ALONG THE FORWARD ROUTE IN REVERSE.

12.3 FROM PRIVATE RANKING FACILITIES: CHECKERS CENTRE IN JOYHURST STREET TO LOTUS GARAGE IN CHATSWORTH MAIN ROAD.

RIGHT BHAKTIVEDANTA SWAMI CIRCLE, RIGHT INTO MAIN STREET, DIRECT INTO FLORENCE NIGHTINGALE DRIVE, LEFT INTO SUNSET AVENUE, LEFT INTO ERICA AVENUE, RIGHT INTO SYRINGA AVENUE, LEFT INTO WOOHURST DRIVE, RIGHT INTO COLLIER AVENUE, LEFT INTO CHATSWORTH MAIN ROAD, AND PROCEED TO LOTUS GARAGE AND RETURN ALONG THE FORWARD ROUTE IN REVERSE TO CHECKERS CENTRE IN JOYHURST STREET.

12.4 FROM PRIVATE RANKING FACILITIES : CHECKERS CENTRE IN JOYHURST STREET TO SILVERGLEN SHOPPING MALL.

RIGHT INTO JOYHURST STREET, RIGHT INTO CHATSWORTH CIRCLE, LEFT INTO CROFTDENE DRIVE, RIGHT INTO SILVERGLEN DRIVE, DIRECT INTO BULL-BULL DRIVE, LEFT INTO HAVENSIDE DRIVE, LEFT INTO SUMMERFIELD ROAD, LEFT INTO PELICAN DRIVE, LEFT INTO SILVERGLEN DRIVE, AND PROCEED INTO SILVERGLEN SHOPPING MALL AND RETURN ALONG THE FORWARD ROUTE IN REVERSE TO CHECKERS IN JOYHURST STREET.



LGKZNG26-2018-OCT

REGION: ALL

12.5 FROM CHECKERS CENTRE IN JOYHURST STREET IN CHATSWORTH, TO DURBAN:

FROM CHECKERS CENTRE IN JOYHURST STREET, CHATSWORTH, RIGHT INTO MAIN STREET, LEFT INTO CHATSDENE STREET, RIGHT INTO FLORENCE NIGHTINGALE DRIVE, LEFT INTO HIGGINSON HIGHWAY, RIGHT INTO CROSSMOOR DRIVE, LEFT INTO MOORCROSS DRIVE, LEFT INTO ROAD 1124 UP UNTIL THE CORNER WITH KLAARWATER DRIVE, AND RETURN ALONG ROAD 1124, LEFT INTO MOORCROSS DRIVE, INTO ARENA PARK DRIVE, RIGHT INTO MOORTON DRIVE, LEFT INTO ROAD 751, LEFT INTO ROAD 701, RIGHT INTO 702, RIGHT INTO ROAD 502, LEFT INTO ROAD 501, RIGHT INTO ARENA PARK DRIVE, LEFT INTO CHATSWORTH CIRCLE, RIGHT INTO MAIN STREET, INTO ROAD 301, RIGHT INTO WOODHURST DRIVE, INTO COLLIER AVENUE, RIGHT INTO CHATSWORTH MAIN ROAD, INTO PELICAN DRIVE, LEFT INTO HAVENSIDE DRIVE, RIGHT INTO IMPALA DRIVE, RIGHT INTO HIGGINSON HIGHWAY, INTO GRIMBYS ROAD, LEFT INTO SOUTH COAST ROAD, RIGHT INTO SOUTHERN FREEWAY, LEFT INTO MOORE ROAD, RIGHT INTO WARWICK AVENUE, RIGHT INTO ALICE STREET, RIGHT INTO SOLDIERS WAY, RIGHT INTO PINE STREET RANK NO. 84 OR ALTERNATIVELY INTO ALBERT STREET, THEN LEFT INTO PRINCE EDWARD STREET INTO RANK 116 AND RETURN ALONG PRINCE ALFRED, INTO SMITH STREET, INTO SOUTHERN FREEWAY AND RETURN ALONG THE FORWARD ROUTE IN REVERSE.

- 12.6 FROM RANK NO. 80 AT R. K. KHANS HOSPITAL IN CHATSWORTH CIRCLE TO CHATSWORTH RIDGE CENTRE IN LINK ROAD, LEFT INTO CHATSWORTH CIRCLE, LEFT INTO CROFTDENE DRIVE, RIGHT INTO MONTDENE DRIVE, LEFT INTO ROAD 702, LEFT INTO ROAD 701, RIGHT INTO ROAD 751, RIGHT INTO MOORTON DRIVE, LEFT INTO ARENA PARK DRIVE, DIRECT INTO MOORCROSS DRIVE, RIGHT INTO CROSSMOOR DRIVE, LEFT INTO MOORCROSS DRIVE, RIGHT INTO KLAARWATER ROAD, RIGHT INTO LINK ROAD, PROCEED TO CHATSWORTH RIDGE CENTRE AND RETURN ALONG THE FORWARD ROUTE IN REVERSE TO R. K. KHANS HOSPITAL IN CHATSWORTH CIRCLE.
- 12.7 MONTFORD TO MONTFORD

FROM RANK NO. 113 AT MONTFORD SHOPPING COMPLEX TO SEVEN TANKS, LEFT INTO ROAD 701, RIGHT INTO ROAD 702, RIGHT INTO ROAD 704, RIGHT INTO NATURE RESERVE ROAD, PROCEED TO SEVEN TANKS AND RETURN ALONG THE FORWARD ROUTE IN REVERSE TO RANK NO. 113 AT MONTFORD SHOPPING COMPLEX.

- 12.8 6. FROM RANK NO 80 AT R. K. KHANS HOSPITAL IN CHATSWORTH CIRCLE TO MOBENI HEIGHTS SHOPPING CENTRE IN IMPALA DRIVE, RIGHT INTO CHATSWORTH CIRCLE, RIGHT INTO FLORENCE NIGHTINGALE DRIVE, RIGHT INTO WESTCLIFF DRIVE, DIRECT INTO PELICAN DRIVE, RIGHT INTO HAVENSIDE DRIVE, RIGHT INTO IMPALA DRIVE, INTO MOBENI HEIGHTS SHOPPING CENTRE AND RETURN ALONG THE FORWARD ROUTE IN REVERSE TO R. K. KHAN HOSPITAL IN CHATSWORTH CIRCLE.
- 12.9 RESTRICTIONS

ROUTE 5 (FROM CHECKERS CENTRE IN JOYHURST STREET IN CHATSWORTH, TO DURBAN) IS LIMITED TO 300 VEHICLES PER DAY TO BE IDENTIFIED BY THE TAXI ASSOCIATION BY MEANS OF AN OPERATIONAL SCHEDULE WHICH MUST BE SUBMITTED TO THE BOARD AND THE METRO POLICE ON A MONTHLY BASIS OR WHEN A CHANGE OCCURS.



LGKZNG26-2018-OCT

| | Province of KwaZulu-Natal | | REGION: ALL |
|------|--|---|---|
| 1) | Application Number: APP0103917 | 2) | Gazette Number: LGKZNG26-2018-OCT |
| 3) | Applicant: KMA HLABISA ID NO. 5710125731082 Association: MASIBAMBISANE TAXI OWNERS ASSOCIATION | 4) | Applicant Address: P.O. BOX 509 MKUZE KWAZULU-NATAL |
| 5) | Existing Licence Holder: NOT APPLICABLE ID NO. NOT APPLICABLE | 6) | 3965 Existing Licence Holder Address: NOT APPLICABLE |
| 7) | Type of application: NEW OPERATING LICENCE | 8) | Operating Licence Number: NOTAVAILABLE |
| 9) | Vehicle Type: MINIBUS | 10) | 1 X 15 (SEATED) + 0 (STANDING) |
| 11) | Region: UMKHANYAKUDE | - | |
| 12.1 | FROM MKUZE TAXI RANK TO ULUNDI TURN LEFT TO RIGHT TO KINGFISHER CROSS N2 TO R618 TURN R RETURN TO THE SAME ROUTE. |) KLE IGHT | BE ROAD, TURN RIGHT TO EAGLE AVE, TURN TO R66 TO ULUNDI, PICK AND DROP AND |
| 12.2 | FROM MKUZE TAXI RANK TO HLABISA TAXI RANK T AVE TURN RIGHT TO KINGFISHER ROAD TURN LEF TURN LEFT TO P235/2 TURN RIGHT TO HLABISA TAX SAME ROUTE. | T TO I | N2 TURN RIGHT TO P450 TURN LEFT TO P470 |
| 12.3 | NDUMO TAXI RANK TO JOHANNESBURG. | | |
| | TURN LEFT TO P443, TURN RIGHT TO D 1841 MANY BHAMBANANA, TURN RIGHT P522 TO JOZINI NKONK TURN RIGHT TO R23, TURN RIGHT TO R23, TURN LE BETHAL, TRICHARD, KINROSE DEVON SPRINGS, TULLEFT TO VOORTREKKER TO BENONI RANK, TURN LOR N17 TO GERMANY TAXI RANK, TURN TO LEFT PLEFT RISSIK AND TURN RIGHT TO DEVILLIERS TO FURN LEFT TO WOLMARANE TURN LEFT TO HARRIS RETURN. | (ONI, EFT TO RN RI EFT T LANTA PARK SON T | TURN RIGHT TO N2 PONGOLA, PIET EMELO O MURRAY STREET, R29 TO GHT R51, PAUL KRUGER HOOFWEG, TURN TO R21 TO BOKSBURG TURN RIGHT TO R29, ATION STREET M2 TO JOHANNESBURG, TURN CITY AND RETURN,OR TURN TO JOE SLOVO FURN LEFT TO DEVILLIERS TO PARK CITY AND |
| 12.4 | FROM MKUZE TAXI RANK, TURN LEFT KLEBE ROAD KINGFISHER, TURN RIGHT STRAIGHT TO PONGOLA LEFT MURRAY STREET R29 TO BETHAL, TRICHARD HOUFWEG TURN LEFT TO VOORTREKKER, TO BENGERMISTON TAXI RANK AND RETURN ON THE SAM | , PIET , KINF ONI R | RETIEF, ERMELO TÜRN RIGHT R23, TURN ROSS, LEANDRA R51 PAUL KRUGER, |
| 12.5 | FROM MKUZE TAXI RANK TO MASHAVANE TURN LE TURN RIGHT TO KINGFISHER TURN RIGHT TO N2 TI TO P443 TURN RIGHT D 1842 PICK AND DROP AND I | JRN F | RIGHT TO P522 TURN LEFT TO P522 TURN LEFT |
| 12.6 | FROM MKUZE TAXI RANK TURN RIGHT EAGLE ROAI MTHUNZINI, GINGINDLOVU, STANGER, UMHLALI, SH EDGECOMBE, AVOCA TO DURBAN AND RETURN | | |
| 12.7 | FROM MKUZE TAXI RANK INTO P2-8 TURN RIGHT P2 MBAZWANE AND RETURN BACK PICK AND DROP O | | |
| 12.8 | FROM MKUZE TAXI RANK TO BIVA TURN LEFT KLEB KINGFISHER TURN RIGHT N2 TURN RIGHT P522 TUI STRAIGHT TO BIVA PICK & DROP AND RETURN ON | RN P5 | 22 TURN P449 TURN LEFT D9 TURN RIGHT D21 |
| 12.9 | FROM MKUZE TAXI RANK TO GOLELA TURN LEFT K TURN RIGHT TO KINGFISHER, TURN RIGHT N2, TUR RETURN ON THE SAME ROUTE. | | |
| 12.1 | KINGFISHER TURN RIGHT, N2 TURN RIGHT P522, TUTHE SAME ROUTE. | JRN L | EFT P443 TO MABUYAKHULU AND RETURN ON |
| 12.1 | FROM MKUZE TAXI RANK, TURN LEFT KLEBE ROAD TO P2-8, TURN RIGHT TO P23 TURN RIGHT TO P444 MABIBI PICK AND DROP AND RETURN ON THE SAM | TUR | N LEFT TO R22 TURN RIGHT TO D1850 TO |



LGKZNG26-2018-OCT

REGION: ALL

| 12.12 | FROM MKUZE TAXI RANK TO EBUHLENI TURN LEFT KLEBE ROAD TURN RIGHT EAGLEAVE TURN RIGHT KINGFISHER CROSS N2 TO R618 TURN LEFT D180 TURN RIGHT TOD240 TURN RIGHT D1812 PICK AND DROP AND RETURN ON THE SAME ROUTE. |
|-------|---|
| 12.13 | FROM MKUZE TAXI RANK, TURN LEFT KLEBE ROAD, TURN RIGHT EAGLE AVE, TURN LEFT KINGFISHER, TURN LEFT P2-8 TURN TO P236, TURN RIGHT TO P444, TURN LEFT D1882, PICK AND DROP AND RETURN ON THE SAME ROUTE. |
| 12.14 | FROM MKUZE TAXI RANK TO EMKHONJENI, TURN LEFT KLEBE ROAD, TURN RIGHT EAGLE AVE, TURN RIGHT KINGFISHER, TURN RIGHT N2, TURN RIGHT P522, TURN RIGHT P449, 7KM PICK AND DROP AND RETURN ON THE SAME ROUTE. |
| 12.15 | FROM MKUZE TAXI RANK, TURN LEFT KLEBE ROAD, TURN RIGHT EAGLE AVE, TURN RIGHT KINGFISHER, TURN RIGHT N2 TURN RIGHT P522, TURN LEFT P443 TO BHAMBANANA, TURN RIGHT P443D1842, PICK AND DROP AND RETURN ON THE SAME ROUTE. |
| 12.16 | FROM MKUZE TAXI RANK TURN LEFT KLEBE ROAD, TURN RIGHT EAGLE AVE, TURN RIGHT KINGFISHER, TURN LEFT N2 TURN, R22 TURN RIGHT D675,PICK AND DROP AND RETURN ON THE SAME ROUTE |
| 12.17 | FROM MKUZE TAXI RANK TO EKUHLEHLENI MKUZE N2, TURN RIGHT P522, BHAMBANANA TURN P443 TO D1841 TURN LEFT TO D1911, EKUHLEHLENI CLINIC AND PICK AND DROP OFF ON THE SAME ROUTES. |
| 12.18 | FROM MKUZE TAXI RANK TO STANGER TURN LEFT KLEBE ROAD TURN RIGHT EAGLE AVE TURN RIGHT KINGFISHER TURN LEFT N2 TURN RIGHT R102 A EMPANGENI, MTUNZINI, GINGINDLOVU, MANDENI TO MANDENI TO STANGER TAXI RANK AND RETURN ON THE SAME ROUTE. |
| 12.19 | FROM MKUZE TAXI RANK, TURN LEFT KLEBE ROAD, TURN EAGLE AVE, TURN RIGHT N2, TURN LEFT R69, TURN LEFT R66,TURN RIGHT TO TAXI RANK AND RETURN ON THE SAME ROUTE. |
| 12.20 | FROM MKUZE TAXI RANK TO MANGQUNGUBEZANA TURN LEFT KLEBE ROAD EAGLE AVE TURN LEFT TO KINGFISHER ROAD TURN LEFT TO P/8 TURN LEFT TO D 1887 PICK AND DROP AND RETURN TO THE SAME ROUTE. |
| 12.21 | FROM MKUZE TAXI RANK TAXI RANK, TURN LEFT KLEBE ROAD, TURN RIGHT EAGLE AVE, TURN RIGHT KINGFISHER, TURN RIGHT N2. JOIN N17 TURN RIGHT BETHAL R545 TURN LEFT N4 TURN RIGHT N1 TURN LEFT N4 TURNRIGHT R511 TURN R510 TURN RIGHT ELAND STREET, TURN LEFT TO VANDEEJJL, TURN RIGHT TO THABAZIMBI TAXI RANK AND RETURN ON THE SAME ROUTE FROM MKUZE TAXI TO PRETORIA TAXI RANK, TURN LEFT KLEBE ROAD, TURN RIGHT EAGLE AVE, TURN RIGHT KINGFISHER, TURN RIGHT N2 JOIN N17 R545, TURN LEFT N4 JOIN M2 TURN RIGHT VENDEN STREET, TURN RIGHT TURN RIGHT IN PRETORIA TAXI RANK AND RETURN ON THE SAME ROUTE. |
| 12.22 | FROM MKUZE TAXI RANK TO NDONSA TURN LEFT TO KLEBE ROAD TURN RIGHT TO EAGLE AVE TURN RIGHT TO KINGFISHER ROAD TURN RIGHT TO N2 TURN RIGHT TO P522 TURN RIGHT TO P449 PICK AND DROP AND RETURN TO THE SAE ROUTE. |
| 12.23 | FROM APPRPOVED TAXI RANK IN MKUZE, TURN LEFT KLEBE ROAD, TURN RIGHT EAGLE ROAD, TO RIGHT TO KINGFISHER, TURN RIGHT N2, STRAIGHT TO PONGOLO, PIET-RETIEF, ERMELO TURN RIGHT TO R23, TURN LEFT TO R21, TURN RIGHT TO R11, TURN LEFT TO MURRAY STREET, R29 TO BETHAL, TURN LEFT TO R29, TRIOCHARD, KINROSE ALENDRA TURN LEFT TO R50, TURN RIGHT TO N17, TURN LEFT TO N3, TURN LEFT TO N12, TURN LEFT TO ANDERSON. |
| 12.24 | FROM MKUZE TAXI RANK TO NONGOMA TURN LEFT TO KLEBE ROAD TURN RIGHT TO EAGLE AVE TURN RIGHT TO KINGFISHER ROAD CROSS N2 R618 TURN RIGHT TO R66 TO NONGOMA PICK AND DROP AND RETURN TO THE SAME ROUTE. |
| 12.25 | FROM APPROVED TAXI RANK IN MKUZE TO WELKOM, TURN LEFT KLEBE ROAD, TURN EAGLE ROAD, TURN RIGHT TO R11, TURN LEFT TO MURRAY STREET R29, BETHAL TRICHARD KINROSS, ALENDRA, DEVON, SPRING N17 TURN LEFT TO N3, TURN LEFT TO N12 CARLTONVILLE, POTCHEFSTROOM TO WELKOM RANK AND RETURN. |
| 12.26 | FROM MKUZE TURN LEFT KELBE ROAD TURN RIGHT EAGLE ROAD TO RIGHT TO KINGFISH ROADTURN RIGHT N2 STRAIGHT TO PONGOLA, PIET RETIEF ERMELO, TURN RIGHT EAGLE ROAD TO RIGHT TO KINGFISHER TURN RIGHT TO R23 TURN LEFT TO R21. |



LGKZNG26-2018-OCT

REGION: ALL

| 12.27 | FROM APPROVED TAXI RANK IN MKUZE TURN LEFT KLEBE ROAD TURN RIGHT EAGLE ROAD TURN RIGHT TO KINGFISHER TURN TO N2 STRAIGHT TO PONGOLA, PIET RETIEF, EMELO TURN RIGHT R23 TURN LEFT R21 TURN RIGHT R11 TURN LEFT MURRAY STREET R29 TO BETHAL, TURN LEFT R29 TRIOCHARD KINROS ALENDRA, AND SPRINGS N17 TURN RIGHT VYFDELAAN R29, TURN RIGHT R51 PAUL KRUGER HOOFWEG TURN, LEFT TO BENONI R29 TURN LEFT TO VOORTREKKER STRAIGHT TO BENONI TAXI RANK TURN, TO PIANTATION STREET M2, TURN LEFT TO RISSIK TURN RIGHT DIVILLERS TO PARK CITY IN JOHANNESBURG OR TURN LEFT JEOXLOVO, TURN LEFT TO WOLMARNE AND TURN LEFT HARRISION TO DEVILLERS TO PARK CITY IN JOHANNESBURG AND RETURN. |
|-------|--|
| 12.28 | FROM MKUZE TAXI RANK TO MSELENI MKUZE P2-8 TURN RIGHT P236,TURN RIGHT P444 TO MSELENI D 1885 AND RETURN BACK PICK AND DROP ON THE SAME ROUTES. |
| 12.29 | FROM MKUZE TAXI RANK INTO P2-8 TURN RIGHT P236 TURN RIGHT P444 TURN RIGHT D820 TO KWAJOBE AND RETURN BACK AND DROP. |
| 12.30 | FROM MKUZE TAXI RANK TO GUJINI MKUZE P2-8 TURN RIGHT P236 TURN RIGHT A1138 GUJINI AND RETURN PICK AND DROP ON THE SAME ROUTES |
| 12.31 | FROM MKUZE TAXI RANK TO MHLEKAZI MKUZE P-2-8 TURN LEFT D1887 TO MHLEKAZI AND RETURN BACK TO THE SAME ROUTES PICK AND DROP |
| 12.32 | FROM MKUZE TAXI RANK TO VELAKUKHANYA MKUZEN2 TURN LEFT D 464 TURN RIGHT P2-8 TURN LEFT A1160 TURN RIGHT A1153 TO VELUKUKHANYA AND RETURN PICK AND DROP ON THE SAME ROUTES. |
| 12.33 | FROM MKUZE TAXI RANK TO TSHANENI P2-8 TURN LEFT A 1158 TSHANENI RETURN BACK PICK AND DROP ON THE SAME ROUTES. |
| 12.34 | FROM MKUZE TAXI RANK TO M AVELA STORE P2-8 TURN RIGHT P 236 TURN LEFT D1823 TO MAVEL AAND RETURN BACK PICK AND DROP ON THE SAME ROUTES |
| 12.35 | FROM MKUZE TAXI RANK TO PONGOLA MKUZE N2 TO PONGOLA TOWN AND RETURN BACK PICK ON THE SAME ROUTES. |
| 12.36 | FROM MKUZE TAXI RANK TO KWASIKHEMELE MKUZE N2 TURN RIGHT P522 TURN RIGHT P449 LEFT D9 TURN D1834 AND GO STRAIGHT TO KWASIKHEMELELE AND TURN PICK AND DROP TO MKUZE TAXI RANK SAME ROUTES. |
| 12.37 | FROM MKUZE TAXI RANK TO EKUHLEHLENI MKUZE N2 TURN RIGHT P522 BHAMBANANA TURN LEFT P443 TO D 1841 TURN LEFT TO D1911 EKUHLEHLENI CLINIC AND PICK AND DROP ON THE SAME ROUTES. |
| 12.38 | FROM MKUZE TO MANYISENI CLINIC MKUZE N2 TURN RIGHT BHAMBANANA TURN LEFT P443 TO D1841 TO MANYISENI CLINIC AND RETURN TO THE SAME ROUTES PICK AND DROP |
| 12.39 | FROM MKUZE TAXI RANK TO NDUMO TOWN MKUZE N2 RIGHT P522 BHAMBANANA TURN RIGHT P443 TURN LRFT P435 TO NDUMO AND RETURN BACK TO THE SAME ROUTES PICK AND DROP. |
| 12.40 | FROM MKUZE TAXI RANK TO HLUHLUWE MKUZE N2 TURN LEFT TO HLUHLUWE AND RETURN PICK AND DROP TO MKUZE TAXI RANK AND SAME ROUTES. |
| 12.41 | FROM MKUZE TAXI RANK TO MTUBATUBA MKUZE TAXI RANK EAGLE TO N2 TURN R102 TO MTUBATUBA AND RETURN PICK AND DROP TO MKUZE TAXI RANK AND SAME ROUTES. |
| 12.42 | FROM MKUZE TAXI RANK TO EMPANGENI MKUZE TAXI RANK EAGLE TO N2 R34 EMPANGENI STATION AND EMPANGENI TO NKWALINI P393 RETURN PICK AND DROP TO MKUZE TAXI RANK AND SAME ROUTES. |
| 12.43 | FROM MKUZE TAXI RANK TO KWANGWANASE, MKUZE N2 TURN RIGHT P522 BHAMBANANA TURN RIGHT TO KWANGWANASE AND RETURN BACK PICK AND DROP ON THE ROUTES. |
| 12.44 | FROM MKUZE TAXI RANK TO JOZINI MKUZE P2-8 TURN RIGHT P236 TURN LEFT P449 TURN LEFT P522 TO JOZINI TOWN RETURN BACK PICK AND DROP ON THE SAME ROUTES. |
| 12.45 | FROM MKUZE TAXI RANK TO INGWAVUMA MKUZE N2 TURN RIGHT P522 BHAMANANA TURN LEFT P443 TO INGWAVUMA AND RETURN BACK PICK AND DROP ON THE SAME ROUTES .MKUZE TO INGWAVUMA MKUZE N2 RIGHT P5232 TURN LEFT D850 P443 TO INGWAVUMA AND RETURN PICK AND DROP ON THE SAME ROUTES. |
| 12.46 | FROM MKUZE TAXI RANK TO INGWAVUMA MKUZE N2 TURN RIGHT P522 TURN LEFT D 850 TURN LEFT D1837 TO INGWAVUMA AND RETURN PICK AND DROP ON THE SAME ROUTES. |



LGKZNG26-2018-OCT

REGION: ALL

1) Application Number: APP0103924

3) Applicant: MZ CHONCO ID NO. 5911045558080

Association: IMBALI 18,BB,& 14 TAXI ASSOCIATION

2) Gazette Number: LGKZNG26-2018-OCT

4) Applicant Address: P O BOX 2555 PIETERMARITZBURG

KWAZULU-NATAL

3200

5) Existing Licence Holder: NOT APPLICABLE

ID NO. NOT APPLICABLE

6) Existing Licence Holder Address:

NOT APPLICABLE

7) Type of application: NEW OPERATING LICENCE

Operating Licence Number: LGKZN0403000055

LGKZN0403000055

9) Vehicle Type: MINIBUS

10) 1 X 15 (SEATED) + 0 (STANDING)

11) Region: UMGUNGUNDLOVU

12.1 FROM IMBALI 14, 18 & BB TO POINTS WITHIN THE PROVINCE OF KZN ONLY. NO PICKING UP OR SETTING DOWN OF PASSENGERS EN ROUTE.

12.2 IMBALI UNIT BB TO SLATTER STREET PIETERMARITZBURG.

FROM TAXI RANK AT UNIT BB ALONG N1 ROAD, INTO N10 ROAD, INTO WILLOWFONTEIN ROAD, INTO FJ SITHOLE ROAD, LEFT INTO SUTHERLAND ROAD, RIGHT INTO EDENDALE ROAD, RIGHT INTO LONGMARKET STREET, (JABU NDLOVU STREET), LEFT INTO RETIEF STREET, LEFT INTO PIETERMARITZ STREET TO DESTINATION AT SLATTER STREET TAXI RANK PIETERMARITZBURG.

8)

RETURN.

FROM SLATTER STREET TAXI RANK INTO PIETERMARITZ STREET TO WEST STREET TAXI RANK, RIGHT INTO LOOP STREET, INTO EDENDALE ROAD, LEFT INTO SUTHERLAND, RIGHT INTO FJ SITHOLE INTO WILLOWFONTEIN ROAD TO N10 INTO TAXI RANK AT UNIT BB.

RESTRICTION

NO PICKING UP AND DROPPING OFF ON ROUTE BETWEEN UNIT BB AND RANK IN PIETERMARITZBURG CENTRAL.

12.3 | IMBALI UNIT 18 TO SLATTER STREET PIETERMARITZBURG

FROM RANK AT IMBALI UNIT 18 ALONG ROAD T3 INTO WILLOWFONTEIN ROAD FROM HERE SAME ROUTE AS ROUTE 1: FROM TAXI RANK AT UNIT BB ALONG N1 ROAD, INTO N10 ROAD, INTO WILLOWFONTEIN ROAD,INTO FJ SITHOLE ROAD, LEFT INTO SUTHERLAND ROAD, RIGHT INTO EDENDALE ROAD, RIGHT INTO LONGMARKET STREET, (JABU NDLOVU STREET), LEFT INTO RETIEF STREET, LEFT INTO PIETERMARITZ STREET TO SLATTER STREET RANK PIETERMARITZBURG.

RETURN

FROM SLATTER STREET RANK INTO PIETERMARITZ STREET TO WEST STREET RANK, INTO WEST STREET, RIGHT INTO LOOP STREET, INTO EDENDALE ROAD LEFT INTO SUTHERLAND , RIGHT INTO FJ SITHOLE INTO WILLOWFONTEIN ROAD INTO T3 TO RANK IN UNIT 18

RESTRICTION

SAME RESTRICTION AS IN ROUTE 1.

2)

4)

8)



GAZETTE

LGKZNG26-2018-OCT

REGION: ALL

1) Application Number: APP0103932

3) Applicant: AZ RADEBE ID NO. 6605255593089

Association: MOOI-RIVER AND DISTRICT TAXI

ASSOCIATION

5) Existing Licence Holder: NOT APPLICABLE

ID NO. NOT APPLICABLE

6) Existing Licence Holder Address:

Gazette Number: LGKZNG26-2018-OCT

NOT APPLICABLE

Applicant Address:

KWAZULU NATAL

PO BOX 834

ESTCOURT

3310

7) Type of application: NEW OPERATING LICENCE

9) Vehicle Type: MINIBUS

11) Region: UMGUNGUNDLOVU

Operating Licence Number: LKNKZN0116754

10) 1 X 15 (SEATED) + 0 (STANDING)

12.1 ROUTE 7

FROM APPROVED TAXI RANK IN MOOI RIVER TO APPROVED TAXI RANK IN ESCOURT AND RETURN From Mooi River Taxi Rank KPX0064 to P1-7,proceed along P1-8 along Lonestreet and turn right to corner Street and turn left into Alexandra Street Taxi Rank,Estcourt. Alternative from P1/8 along Lown Street,turn right to Drummond and turn right to Corner Street into Alexandra Street Taxi Rank,loading and loading along the route

and return with the same route

3)



GAZETTE

LGKZNG26-2018-OCT

REGION: ALL

1) Application Number: APP0103935

Applicant: SP THAVER ID NO. 6101215196080

Association: CHATSWORTH MINIBUS ASSOCIATION

2) Gazette Number: LGKZNG26-2018-OCT

4) Applicant Address: 50 CROFTDENE DRIVE

CHATSWORTH DURBAN

KWA-ZULU NATAL

4092

5) Existing Licence Holder: NOT APPLICABLE

ID NO. NOT APPLICABLE

6) Existing Licence Holder Address:

NOT APPLICABLE

7) Type of application: NEW OPERATING LICENCE

8) Operating Licence Number: LKNKZN0115009

9) Vehicle Type: MINIBUS TAXI

10) 1 X 9-16 (SEATED) + 0 (STANDING)

11) Region: NINGIZMU 2

12.1 5. FROM CHECKERS CENTRE IN JOYHURST STREET IN CHATSWORTH, TO DURBAN:

From Checkers Centre in Joyhurst Street, Chatsworth, right into Main Street, left into Chatsdene Street, right into Florence Nightingale Drive, left into Higginson Highway, right into Crossmoor Drive, left into Moorcross Drive, left into Road 1124 up until the corner with Klaarwater Drive, and return along Road 1124, left into Moorcross Drive, into Arena Park Drive, right into Moorton Drive, left into Road 751, left into Road 701, right into 702, right into Road 502, left into Road 501, right into Arena Park Drive, left into Chatsworth Circle, right into Main Street, into Road 301, right into Woodhurst Drive, into Collier Avenue, right into Chatsworth Main Road, into Pelican Drive, left into Havenside Drive, right into Impala Drive, right into Higginson Highway, into Grimbys Road, left into South Coast Road, right into Southern Freeway, left into Moore Road, right into Warwick Avenue, right into Alice Street, right into Soldiers Way, right into Pine Street Rank No. 84 or alternatively into Albert Street, then left into Prince Edward Street into Rank 116 and return along Prince Alfred, into Smith Street, into Southern Freeway and return along the forward route in reverse.



LGKZNG26-2018-OCT

REGION: ALL

1) Application Number: APP0103936

Applicant: SP THAVER ID NO. 6101215196080

3)

Association: CHATSWORTH MINIBUS ASSOCIATION

2) Gazette Number: LGKZNG26-2018-OCT

4) Applicant Address: 50 CROFTDENE DRIVE

CHATSWORTH DURBAN

KWA-ZULU NATAL 4092

5) Existing Licence Holder: NOT APPLICABLE

ID NO. NOT APPLICABLE

6) Existing Licence Holder Address:

NOT APPLICABLE

7) Type of application: NEW OPERATING LICENCE

8) Operating Licence Number: LKNKZN0115007

9) Vehicle Type: MINIBUS TAXI 10) 1 X 9-16 (SEATED) + 0 (STANDING)

11) Region: NINGIZMU 2

12.1 5. FROM CHECKERS CENTRE IN JOYHURST STREET IN CHATSWORTH, TO DURBAN:

From Checkers Centre in Joyhurst Street, Chatsworth, right into Main Street, left into Chatsdene Street, right into Florence Nightingale Drive, left into Higginson Highway, right into Crossmoor Drive, left into Moorcross Drive, left into Road 1124 up until the corner with Klaarwater Drive, and return along Road 1124, left into Moorcross Drive, into Arena Park Drive, right into Moorton Drive, left into Road 751, left into Road 701, right into 702, right into Road 502, left into Road 501, right into Arena Park Drive, left into Chatsworth Circle, right into Main Street, into Road 301, right into Woodhurst Drive, into Collier Avenue, right into Chatsworth Main Road, into Pelican Drive, left into Havenside Drive, right into Impala Drive, right into Higginson Highway, into Grimbys Road, left into South Coast Road, right into Southern Freeway, left into Moore Road, right into Warwick Avenue, right into Alice Street, right into Soldiers Way, right into Pine Street Rank No. 84 or alternatively into Albert Street, then left into Prince Edward Street into Rank 116 and return along Prince Alfred, into Smith Street, into Southern Freeway and return along the forward route in reverse.



LGKZNG26-2018-OCT

REGION: ALL

1) Application Number: APP0103940

3) Applicant: GP PITTERSON ID NO. 5610225107086

Association: EASTWOOD TAXI ASSOCIATION

5) Existing Licence Holder: NOT APPLICABLE

ID NO. NOT APPLICABLE

7) Type of application: NEW OPERATING LICENCE

9) Vehicle Type: MINIBUS

11) Region: UMGUNGUNDLOVU

2) Gazette Number: LGKZNG26-2018-OCT

4) Applicant Address: P O BOX 20010 ASHBURTON 3213

6) Existing Licence Holder Address:

NOT APPLICABLE

8) Operating Licence Number: LKNKZN0124790

10) 1 X 15 (SEATED) + 0 (STANDING)



LGKZNG26-2018-OCT

REGION: ALL

12.1 1. EASTWOOD (VIA MANNING AVENUE)

INBOUND:

From (Origin): Eastwood – Starling Road Terminus (KPR0182)

To Destination): Freedom Square Terminal No.2 - Off Church (KPC0001

Route: Starling, G111 – 53, G111 – 74, G111- 53, Starling Kingfisher, Chief Mhlabunzima (Baynes Drift), Manning, Masukwana (East), Church.

OUTBOUND:

From (Origin): Freedom Square Terminal No.2 – Off Church (KPC001) To (Destination): Eastwood – Starling Road Terminus (KPR0182)

Route: Old Market, Langalibalele (Longmarket), Murphy, Church,

Masukwana (East), Manning, Chief Mhlabunzima (Baynes Drift), Kingfisher, Starling.

ALTERNATE ROUTINGS

INBOUND:

- A1. Starling, G111-53, G111 74, return G111-74, G111 53, Starling, Kingfisher, Chief Mhlabunzima (Baynes Drift), Sheffield, Birmingham, Chief Mhlabunzima (Baynes Drift), Manning, Jabu Ndlovu (Loop), Retief, Church.
- A2. Starling, G111-53, G111-74, return G111-74, G111-53, Starling, Kingfisher, Chief Mhlabunzima (Baynes Drift), Sheffield, Birmingham, Chief Mhlabunzima (Baynes Drift), Manning, Jabu Ndlovu (Loop), Boshoff, Church.
- B1. Starling, G111-53, G111-74, return G111-74, G111-53, Starling, Kingfisher, Chief Mhlabunzima (Baynes Drift), Manning, Chesterfield, return Chesterfield, Manning, Jabu Ndlovu (Loop), Retief, Church.
- B2. Starling, G111-53, G111-74, return G111-74, G111-53, Starling, Kingfisher, Chief Mhlabunzima (Baynes Drift), Manning, Chesterfield, return Chesterfield, Manning, Jabu Ndlovu (Loop), Boshoff, Church.

OUTBOUND:

A. Old Market, Langalibalele (Longmarket), Murphy, Church, Retief, Langalibalele (Longmarket), Masukwana (East), Manning, Chief Mhlabunzima (Baynes Drift), Kingfisher, Starling.

B. Old Market, Langalbalele (Longmarket), Murphy, Church, Retief, Langalibelele (Longmarket), Masukwana (East), Manning, Chesterfield, return Chesterfield, Manning, Chief Mhlabunzima (Baynes Drift), Kingfisher, Starling.

C. Old Market, Langalibalele (Longmarket), Masukwana (East), Manning, Chief Mhlabunzima (Baynes Drift, Birmingham, Sheffield, Chief Mhlabunzima (Baynes Drift), Kingfisher, Starling.



LGKZNG26-2018-OCT

REGION: ALL

12.2 2. EASTWOOD (VIA OHRTMANN ROAD)

INBOUND:

From (Origin): Eastwood – Starling Road Terminus (KPR0182)

To (Destination): Freedom Square Terminal No.2 – off Church (KPC0001)

Route: Starling, G111 - 53, G111 - 74, return G111 - 74, G111 - 53, Starling, Kingfisher, Chief Mhlabunzima

(Baynes Drift),

Manning, Orthmann, Echo, Masukwana (East), Church.

OUTBOUND:

From (Origin): Freedom Square Terminal No.2 – off Church (KPC0001) To (Destination): Eastwood – Starling Road Terminus (KPC0182)

Route: Old Market, Langalibalele (Longmarket), Murphy, Church,

Masukwana (East), Echo, Ohrtmann, Manning, Chief Mhlabunzima (Baynes Drift), Kingfisher, Starling.

ALTERNATING ROUTES:

- A1. Starling, G111 53, G111 74, Return G111 74, G111 53, Starling Kingfisher, Chief Mhlabunzima (Baynes Drift), Manning, Ohrtmann, Echo, Masukwana (East), Jabu Ndlovu (Loop), Retief, Church.
- A2. Starling, G111 53, G111 74, Return G111 74, G111 53, Starling Kingfisher, Chief Mhlabunzima (Baynes Drift), Manning, Ohrtmann, Echo, Masukwana (East), Jabu Ndlovu (Loop), Boshoff.
- B1. Starling, G111 53, G111 74, Return G111 74, G111 53, Starling Kingfisher, Chief Mhlabunzima (Baynes Drift), Sheffield, Birmingham, Chief Mhlabunzima (Baynes Drift), Manning, Ohrtmann, Echo, Masukwana (East), Jabu Ndlovu (Loop), Retief, Church
- B2. Starling, G111 53, G111 74, Return G111 74, G111 53, Starling Kingfisher, Chief Mhlabunzima (Baynes Drift), Sheffield, Birmingham, Chief Mhlabunzima (Baynes Drift), Manning, Ohrtmann, Echo, Masukwana (East), Jabu Ndlovu (Loop), Boshoff, Church
- C1. Starling, G111 53, G111 74, Return G111 74, G111 53, Starling Kingfisher, Chief Mhlabunzima (Baynes Drift), Manning, Chesterfield, return Chesterfiled, Manning, Ohrtmann, Echo, Masukwana (East), Jabu Ndlovu (Loop), Retief, Church.
- C2. Starling, G111 53, G111 74, Return G111 74, G111 53, Starling Kingfisher, Chief Mhlabunzima (Baynes Drift), Manning, Chesterfield, return Chesterfiled, Manning, Ohrtmann, Echo, Masukwana (East), Jabu Ndlovu (Loop), Boshoff, Church.

OUTBOUND:

- A1. Old Market, Langalibalele (Longmarket), Murphy, Church, Retief, Langalibalele (Longmarket), Masukwana (East), Echo, Ohrtmann, Manning, Chesterfield, return Chesterfield, Manning, Chief Mhlabunzima (Baynes Drift), Kingfisher, Starling.
- A2. Old Market, Langalibalele (Longmarket), Murphy, Church, Retief, Langalibalele Ohrtmann, Manning, Chief Mhlabunzima (Baynes Drift), Birmingham, Sheffield, Chief Mhlabunzima (Baynes Drift), Kingfisher, Starling.

RESTRICTION:

ALONG OHRTMANN ROAD, ONLY OFF – LOADOF PASSENGERS IS PERMITTED. THE LOADING OF PASSENGERS ALONG THIS SECTIONOF THE ROUTE IS NOT PERMITTED.



LGKZNG26-2018-OCT

REGION: ALL

12.3 3. PANORAMA GARDENS:

INBOUND:

From (Origin): Essenwood/Navan Boulevard Terminus (KPR0171) To (Destination): Freedom Square Terminal No.2 – off Church

Route: Essenwood, return Essenwood, Navan Boulevard (up to Chief Mhlabunzima {Baynes Drift}), return Navan Boulevard, Birmingham, Bhambatha (Greytown).

OUTBOUND:

From (Origin): Freedom Square Terminal No.2 – off Church (KPC0001) To (Destination): Essenwood/ Navan Boulevard Terminus (KPR0171)

Route: Old Market, Langalibalele (Longmarket), Murphy, Church, Bhambatha (Greytown), Birmingham, Navan Boulevard.

ALTERNATING ROUTES:

INBOUND:

- A. Essenwood, return Essenwood, Navan Boulevard (up to Chief Mhlabunzima (Baynes Drift)), return Navan Boulevard Birmingham Chief Mhlabunzima (Baynes Drift) Manning, Masukwana (East), Church.
- B. Essenwood, return Essenwood, Navan Boulevard (up to Chief Mhlabunzima (Baynes Drift)), return Navan Boulevard Birmingham Chief Mhlabunzima (Baynes Drift) Manning, Jabu Ndlovu (Loop), Retief, Church.
- C. Essenwood, return Essenwood, Navan Boulevard (up to Chief Mhlabunzima (Baynes Drift)), return Navan Boulevard Birmingham Chief Mhlabunzima (Baynes Drift) Manning, Jabu Ndlovu (Loop), Boshoff, Church.

OUTBOUND:

- A1. Old Market, Langalibalele (Longmarket), Masukwana (East), Manning, Chief Mhlabunzima (Baynes Drift), Birmingham, Navan Boulevard.
- A2. Old Market, Old Market, Langalibalele (Longmarket), Masukwana (East), Manning, Chesterfield, return Chesterfield, Manning, Chief Mhlabunzima (Baynes Drift), Birmingham, Navan Boulevard.
- B1. Old Market, Langalibalele (Longmarket), Murphy, Church, Masukwana (East), Manning, Chief Mhlabunzima (Baynes Drift), Birmingham, Navan Boulevard.
- B2. Old Market, Langalibalele (Longmarket), Murphy, Church, Masukwana (East), Manning, Chesterfield, return Chesterfield, Manning, Chief Mhlabunzima (Baynes Drift), Birmingham, Navan Boulevard.



LGKZNG26-2018-OCT

REGION: ALL

1) Application Number: APP0103952

3) Applicant: MW MBAMBO ID NO. 6401135377087

Association: UMLAZI NORTH TAXI OWNERS

ASSOCIATION

5) Existing Licence Holder: NOT APPLICABLE

ID NO. NOT APPLICABLE

2) Gazette Number: LGKZNG26-2018-OCT

4) Applicant Address:
H98 UMLAZI TOWNSHIP
PO UMLAZI
DURBAN
4066

6) Existing Licence Holder Address:

Operating Licence Number: NOTAVAILABLE

NOT APPLICABLE

7) Type of application: NEW OPERATING LICENCE

10) 1 X 15 (SEATED) + 0 (STANDING)

9) Vehicle Type: MINIBUS

11) Region: NINGIZMU 2

12.1 FROM APPROVED TAXI RANK UMLAZI STATION NORTH SIDE ALONG SOKESIMBONE ROAD, TURN LEFT INTO KING DINGANE LEFT INTO SIBUSISO MDAKANE ROAD BECOMING ROAD R1902, PICK AND 'DROP, TURN LEFT INTO PRINCE MCWAYIZENI AND TURN LEFT INTO ISIPINGO OLD MAIN ROAD LEFT TO APPROVED TAXI RANK AT ALEXANDRA ROAD, LEFT INTO CHURCH LANE, TURN RIGHT INTO NWABI ROAD BACK TO ISIPINGO OLD MAIN ROAD AND PROCEED TO UMLAZI TAXI RANK ALONG THE SAME ROUTE IN REVERSE.

8)

- 12.2 FROM APPROVED TAXI RANK UMLAZI STATION NORTH SIDE SOKESIMBONE TURN LEFT KING DINGANE BORABORA TURN AROUND BACK TO KING DINGANE LEFT SIBUSISO MDAKANE ROAD BECOMING ROAD R1902 PICK 'N DROP TURN LEFT MANGOSUTHU HIGHWAY PICK 'N DROP PRINCE MSHIYENI MEMORIAL HOSPITAL TURN LEFT TO R102 UMBILO ROAD, BEREA ROAD AND PROCEED INTO AND ALONG THE WESTERN FREEWAY (N3) TURN LEFT INTO M13 AND TURN LEFT INTO RICHMOND ROAD, TURN RIGHT INTO ALEXANDRA ROAD, CLARK ROAD RIGHT INTO MOSS ROAD RIGHT INTO ALEXANDRA ROAD TO APPROVED TAXI STOP IN SWANFIELD ROAD, WESTMED, AND RETURN ALONG THE SAME ROUTE TO UMLAZI NORTH TAXI RANK IN REVERSE.
- 12.3 FROM APPROVED TAXI RANK UMLAZI STATION NORTH SIDE SOKESIMBONE ROAD TURN LEFT KING DINGANE, BORABORA ROAD TURN AROUND BACK INTO KING DINGANE LEFT INTO SIBUSISO MDAKANE ROAD BECOMING ROAD R1902 PICK 'N DROP, TURN LEFT INTO PRINCE MCWAHYENZI AND TURN LEFT INTO ISIPINGO OLD MAIN ROAD, TURN RIGHT INTO RANA ROAD, TURN RIGHT INTO R102 TURN LEFT INTO PROSPECTION INDUSTRIAL AREA, PICK UP AND SET DOWN AND RETURN TO UMLAZI NORTH TAXI RANK ALONG THE SAME ROUTE IN REVERSE.
- 12.4 FROM APPROVED TAXI RANK UMLAZI STATION NORTH SIDE INTO SOKESIMBONE ROAD LEFT INTO KING DINGANE BORABORA TURN AROUND TO KING DINGANE, LEFT INTO SIBUSISO MDAKANE ROAD R1902 PICK N' DROP LEFT INTO MANGOSUTHU HIGH WAY PICK 'N DROP LEFT INTO PRINCE MSHIYENI MEMORIAL HOSPITAL, BACK TO MANGOSUTHU HIGHWAY, LEFT INTO R102, RIGHT INTO M4, LEFT INTO MOORE ROAD RIGHT INTO WARWICK AVENUE, TURN RIGHT TO WEST STREET DROP PASSENGERS ALONG WEST STREET RIGHT INTO POINT ROAD RIGHT INTO FISHER STREET, RIGHT INTO SHEPSTONE STREET, LEFT INTO PINE STREET, RIGHT INTO FIELD STREET, LEFT INTO QUEEN STREET TAXI RANK AND PROCEED TO QUEEN STREET RANK.

OR

FROM QUEEN STREET, RIGHT INTO RUSSELL STREET, LEFT INTO LEOPOLD STREET, LEFT INTO MARKET ROAD, INTO THE SERVICE ROAD BEHIND THE ENGLISH MARKET, AND PROCEED TO THE TAXI BANK.

RETURN

FROM QUEEN STREET TAXI RANK, RIGHT INTO RUSSELL STREET, LEFT INTO LEOPOLD STREET, LEFT INTO MARKET ROAD, INTO WILLIAMS ROAD, LEFT INTO MOORE ROAD, INTO INKOSI ALBERT LUTHULI FREEWAY (M4), AND PROCEED TO UMLAZI ALONG THE FORWARD ROUTE IN REVERSE.

FROM WARWICK AVENUE TAXI RANK, LEFT INTO WEST STREET, RIGHT INTO WILLIAMS ROAD, LEFT INTO MOORE ROAD, INTO INKOSI ALBERT LUTHULI FREEWAY (M4), AND PROCEED TO UMLAZI ALONG THE FORWARD ROUTE IN REVERSE NB:NO PICKING UP OF PASSENGERS IN THE CBD ON THE INWARD JOURNEY AND NO DROPPING OFF ON THE OUTWARD JOURNEY.



LGKZNG26-2018-OCT

REGION: ALL

12.5 FROM APPROVED TAXI RANK UMLAZI STATION NORTH SIDE SOKESIMBONE ROAD, LEFT INTO KING DINGANE, BORABORA TURN TO KING DINGANE INTO SIBUSISO MDAKANE ROAD BECOMING ROAD R1902, PICK 'N DROP, JOINING SOUTH COAST ROAD, EDWIN SWALES VC DRIVE, M7 RIGHT INTO SARNIA ROAD PASS ROSSBURGH, RIGHT TURN UMBILO ROAD RIGHT TURN GALE STREET TURN RIGHT INTO DALTON ROAD TO APPROVED TAXI STOP IN DALTON ROAD.

RETURN.

FROM DALTON ROAD, TURN RIGHT INTO WILLIAMS ROAD, INTO SYDNEY ROAD, INTO SARNIA, UMBILO ROAD, INTO EDWIN SWALES VC DRIVE (M7), RIGHT INTO SOUTH COAST ROAD, INTO MANGOSUTHU HIGHWAY (M30), RIGHT INTO ROAD 1902 INTO SIBUSISO MDAKANE AND PROCEED AS PER FORWARD ROUTE IN REVERSE TO UMLAZI TAXI RANK AT UMLAZI STATION NORTH SIDE.



LGKZNG26-2018-OCT

REGION: ALL

1) Application Number: APP0103954

3) Applicant: MW MBAMBO ID NO. 6401135377087

Association: UMLAZI NORTH TAXI OWNERS

ASSOCIATION

5) Existing Licence Holder: NOT APPLICABLE

ID NO. NOT APPLICABLE

Vehicle Type: MINIBUS

2) Gazette Number: LGKZNG26-2018-OCT

4) Applicant Address:
H98 UMLAZI TOWNSHIP
PO UMLAZI
DURBAN
4066

6) Existing Licence Holder Address:

Operating Licence Number: NOTAVAILABLE

NOT APPLICABLE

7) Type of application: NEW OPERATING LICENCE

10) 1 X 15 (SEATED) + 0 (STANDING)

8)

11) Region: NINGIZMU 2

9)

- 12.1 FROM APPROVED TAXI RANK UMLAZI STATION NORTH SIDE ALONG SOKESIMBONE ROAD, TURN LEFT INTO KING DINGANE LEFT INTO SIBUSISO MDAKANE ROAD BECOMING ROAD R1902, PICK AND 'DROP, TURN LEFT INTO PRINCE MCWAYIZENI AND TURN LEFT INTO ISIPINGO OLD MAIN ROAD LEFT TO APPROVED TAXI RANK AT ALEXANDRA ROAD, LEFT INTO CHURCH LANE, TURN RIGHT INTO NWABI ROAD BACK TO ISIPINGO OLD MAIN ROAD AND PROCEED TO UMLAZI TAXI RANK ALONG THE SAME ROUTE IN REVERSE.
- 12.2 FROM APPROVED TAXI RANK UMLAZI STATION NORTH SIDE SOKESIMBONE TURN LEFT KING DINGANE BORABORA TURN AROUND BACK TO KING DINGANE LEFT SIBUSISO MDAKANE ROAD BECOMING ROAD R1902 PICK 'N DROP TURN LEFT MANGOSUTHU HIGHWAY PICK 'N DROP PRINCE MSHIYENI MEMORIAL HOSPITAL TURN LEFT TO R102 UMBILO ROAD, BEREA ROAD AND PROCEED INTO AND ALONG THE WESTERN FREEWAY (N3) TURN LEFT INTO M13 AND TURN LEFT INTO RICHMOND ROAD, TURN RIGHT INTO ALEXANDRA ROAD, CLARK ROAD RIGHT INTO MOSS ROAD RIGHT INTO ALEXANDRA ROAD TO APPROVED TAXI STOP IN SWANFIELD ROAD, WESTMED, AND RETURN ALONG THE SAME ROUTE TO UMLAZI NORTH TAXI RANK IN REVERSE.
- 12.3 FROM APPROVED TAXI RANK UMLAZI STATION NORTH SIDE SOKESIMBONE ROAD TURN LEFT KING DINGANE, BORABORA ROAD TURN AROUND BACK INTO KING DINGANE LEFT INTO SIBUSISO MDAKANE ROAD BECOMING ROAD R1902 PICK 'N DROP, TURN LEFT INTO PRINCE MCWAHYENZI AND TURN LEFT INTO ISIPINGO OLD MAIN ROAD, TURN RIGHT INTO RANA ROAD, TURN RIGHT INTO R102 TURN LEFT INTO PROSPECTION INDUSTRIAL AREA, PICK UP AND SET DOWN AND RETURN TO UMLAZI NORTH TAXI RANK ALONG THE SAME ROUTE IN REVERSE.
- 12.4 FROM APPROVED TAXI RANK UMLAZI STATION NORTH SIDE INTO SOKESIMBONE ROAD LEFT INTO KING DINGANE BORABORA TURN AROUND TO KING DINGANE, LEFT INTO SIBUSISO MDAKANE ROAD R1902 PICK N' DROP LEFT INTO MANGOSUTHU HIGH WAY PICK 'N DROP LEFT INTO PRINCE MSHIYENI MEMORIAL HOSPITAL, BACK TO MANGOSUTHU HIGHWAY, LEFT INTO R102, RIGHT INTO M4, LEFT INTO MOORE ROAD RIGHT INTO WARWICK AVENUE, TURN RIGHT TO WEST STREET DROP PASSENGERS ALONG WEST STREET RIGHT INTO POINT ROAD RIGHT INTO FISHER STREET, RIGHT INTO SHEPSTONE STREET, LEFT INTO PINE STREET, RIGHT INTO FIELD STREET, LEFT INTO QUEEN STREET TAXI RANK AND PROCEED TO QUEEN STREET RANK.

OR

FROM QUEEN STREET, RIGHT INTO RUSSELL STREET, LEFT INTO LEOPOLD STREET, LEFT INTO MARKET ROAD, INTO THE SERVICE ROAD BEHIND THE ENGLISH MARKET, AND PROCEED TO THE TAXI RANK.

RETURN

FROM QUEEN STREET TAXI RANK, RIGHT INTO RUSSELL STREET, LEFT INTO LEOPOLD STREET, LEFT INTO MARKET ROAD, INTO WILLIAMS ROAD, LEFT INTO MOORE ROAD, INTO INKOSI ALBERT LUTHULI FREEWAY (M4), AND PROCEED TO UMLAZI ALONG THE FORWARD ROUTE IN REVERSE.

FROM WARWICK AVENUE TAXI RANK, LEFT INTO WEST STREET, RIGHT INTO WILLIAMS ROAD, LEFT INTO MOORE ROAD, INTO INKOSI ALBERT LUTHULI FREEWAY (M4), AND PROCEED TO UMLAZI ALONG THE FORWARD ROUTE IN REVERSE NB:NO PICKING UP OF PASSENGERS IN THE CBD ON THE INWARD JOURNEY AND NO DROPPING OFF ON THE OUTWARD JOURNEY.



LGKZNG26-2018-OCT

REGION: ALL

FROM APPROVED TAXI RANK UMLAZI STATION NORTH SIDE SOKESIMBONE ROAD, LEFT INTO KING DINGANE, BORABORA TURN TO KING DINGANE INTO SIBUSISO MDAKANE ROAD BECOMING ROAD R1902, PICK 'N DROP, JOINING SOUTH COAST ROAD, EDWIN SWALES VC DRIVE, M7 RIGHT INTO SARNIA ROAD PASS ROSSBURGH, RIGHT TURN UMBILO ROAD RIGHT TURN GALE STREET TURN RIGHT INTO DALTON ROAD TO APPROVED TAXI STOP IN DALTON ROAD.

RETURN.

FROM DALTON ROAD, TURN RIGHT INTO WILLIAMS ROAD, INTO SYDNEY ROAD, INTO SARNIA, UMBILO ROAD, INTO EDWIN SWALES VC DRIVE (M7), RIGHT INTO SOUTH COAST ROAD, INTO MANGOSUTHU HIGHWAY (M30), RIGHT INTO ROAD 1902 INTO SIBUSISO MDAKANE AND PROCEED AS PER FORWARD ROUTE IN REVERSE TO UMLAZI TAXI RANK AT UMLAZI STATION NORTH SIDE.



LGKZNG26-2018-OCT

REGION: ALL

1) Application Number: APP0103955

3) Applicant: ME DLAMINI ID NO. 6705275209086

Association: MUSGRAVE TAXI ASSOCIATION (M&M)

4) Applicant Address:

PÖ BOX 4653 STANDERTON KWA-ZULU NATAL

2430

2)

5) Existing Licence Holder: NOT APPLICABLE

ID NO. NOT APPLICABLE

6) Existing Licence Holder Address:

Gazette Number: LGKZNG26-2018-OCT

NOT APPLICABLE

7) Type of application: NEW OPERATING LICENCE

E

8) Operating Licence Number:

LGKZN1303000407

9) Vehicle Type: MINIBUS TAXI

10) 1 X 9-16 (SEATED) + 0 (STANDING)

11) Region: DURBAN CENTRAL

12.1 INTER-CITY TO MUSGRAVE (BEREA & MORNINGSIDE):

FROM APPROVED TAXI RANK IN PINE STREET TURN LEFT INTO GARDINER STREET TURN RIGHT INTO SMITH STREET PICK UP ALONG SMITH STREET ALL COMMUTERS INTENDED TO BE CONVEY TO BEREA ROAD AND BEREA CENTRE THEN PROCEED TO (M13) BEREA ROAD PICK UP AND DROP-OFF ALONG BEREA ROAD THEN TURN RIGHT INTO ESSENWOOD ROAD PICK UP AND DROP-OFF AT MUSGRAVE CENTRE, PICK- UP AND DROP -OFF AND PROCEED THEN TURN RIGHT INTO ST THOMAS ROAD PICK-UP AND DROP-OFF THEN TURN LEFT INTO MUSGRAVE ROAD AND PROCEED AND THEN PICK-UP AND DROP-OFF ALONG THE WAY TILL MITCHELL PARK THEN TURN RIGHT INTO FLORIDA ROAD PICK-UP AND DROP-OFF AND PROCEED INTO WINDERMERE ROAD, MITCHELL CIRCLE AND PICK-UP AND DROP-OFF THEN LEFT INTO 1ST AVE THEN LEFT INTO KENT ROAD, PICK-UP AND DROP-OFF AT GAME CITY THEN TURN RIGHT INTO (R102)UMGENI ROAD PICK-UP AND DROP-OFF ALL COMMUTERS INTENDED TO BE CONVEY INTO CITY CENTRE, TEACHERS CENTRE, KWAMASHU-RANK. NEWLANDS EAST TAXI RANK, WENTWORTH TAXI RANK AND THE WORKSHOP, PROCEED INTO SOLDIERS WAY THEN PROCEED INTO GARDINER STREET THEN TURN LEFT INTO WEST STREET DROP-OFF ONLY AND TURN LEFT INTO ALIWAL STREET THEN LEFT INTO PINE STREET WHERE THE STARTING POINT IS SITUATED, RANK 115.

12.2 FROM APPROVED TAXI RANK IN PINE STREET TURN LEFT INTO GARDINER STREET THEN TURN RIGHT INTO SMITH STREET THEN RIGHT INTO FIELD STREET, PICK-UP ALL COMMUTERS INTENDED TO BE CONVEY TO KWAMASHU RANK, TEACHERS CENTRE, DURBAN RAILWAY STATION, GAME CITY AND ALL THE WAY TO MORNINGSIDE AND BEREA AREAS THEN PROCEED INTO ALBERT STREET AND PROCEED INTO (R102) UMGENI ROAD PICK-UP AND DROP- OFF AT DURBAN RAILWAY STATION PICK-UP AND DROP-OFF THEN TURN LEFT INTO KENT ROAD PICK-UP AND DROP-OFF AT THE GAME CITY PROCEED INTO 1ST AVE THEN MITCHELL CIRCLE PROCEED INTO FLORIDA PICK-UP AND DROP-OFF EN ROUTE THEN TURN LEFT INTO MUSGRAVE ROAD PICK-UP AND DROP-OFF ALONG THE ROUTE AND AT MUSGRAVE CENTRE THEN PROCEED AND TURN LEFT INTO (M13)BEREA ROAD NORTH PICK-UP AND DROP-OFF THEN TURN RIGHT INTO BOTANIC GARDENS AND ALONG BEREA ROAD THEN PROCEED INTO WEST STREET AND DROPPING-OFF ONLY TILL TURN LEFT INTO ALIWAL STREET THEN LEFT INTO PINE STREET WHERE THE STARTING POINT IS SITUATED, RANK 115.



LGKZNG26-2018-OCT

REGION: ALL

1) Application Number: APP0103960

3) Applicant: MW MBAMBO ID NO. 6401135377087

Association: UMLAZI NORTH TAXI OWNERS

ASSOCIATION

5) Existing Licence Holder: NOT APPLICABLE

ID NO. NOT APPLICABLE

2) Gazette Number: LGKZNG26-2018-OCT

4) Applicant Address: H 98 UMLAZI TOWNSHIP PO UMLAZI DURBAN 4066

6) Existing Licence Holder Address:

Operating Licence Number: NOTAVAILABLE

NOT APPLICABLE

7) Type of application: NEW OPERATING LICENCE

9) Vehicle Type: MINIBUS 10) 1 X 15 (SEATED) + 0 (STANDING)

11) Region: NINGIZMU 2

12.1 FROM APPROVED TAXI RANK UMLAZI STATION NORTH SIDE ALONG SOKESIMBONE ROAD, TURN LEFT INTO KING DINGANE LEFT INTO SIBUSISO MDAKANE ROAD BECOMING ROAD R1902, PICK AND 'DROP, TURN LEFT INTO PRINCE MCWAYIZENI AND TURN LEFT INTO ISIPINGO OLD MAIN ROAD LEFT TO APPROVED TAXI RANK AT ALEXANDRA ROAD, LEFT INTO CHURCH LANE, TURN RIGHT INTO NWABI ROAD BACK TO ISIPINGO OLD MAIN ROAD AND PROCEED TO UMLAZI TAXI RANK ALONG THE SAME ROUTE IN REVERSE.

8)

- FROM APPROVED TAXI RANK UMLAZI STATION NORTH SIDE SOKESIMBONE TURN LEFT KING DINGANE BORABORA TURN AROUND BACK TO KING DINGANE LEFT SIBUSISO MDAKANE ROAD BECOMING ROAD R1902 PICK 'N DROP TURN LEFT MANGOSUTHU HIGHWAY PICK 'N DROP PRINCE MSHIYENI MEMORIAL HOSPITAL TURN LEFT TO R102 UMBILO ROAD, BEREA ROAD AND PROCEED INTO AND ALONG THE WESTERN FREEWAY (N3) TURN LEFT INTO M13 AND TURN LEFT INTO RICHMOND ROAD, TURN RIGHT INTO ALEXANDRA ROAD, CLARK ROAD RIGHT INTO MOSS ROAD RIGHT INTO ALEXANDRA ROAD TO APPROVED TAXI STOP IN SWANFIELD ROAD, WESTMED, AND RETURN ALONG THE SAME ROUTE TO UMLAZI NORTH TAXI RANK IN REVERSE.
- 12.3 FROM APPROVED TAXI RANK UMLAZI STATION NORTH SIDE SOKESIMBONE ROAD TURN LEFT KING DINGANE, BORABORA ROAD TURN AROUND BACK INTO KING DINGANE LEFT INTO SIBUSISO MDAKANE ROAD BECOMING ROAD R1902 PICK 'N DROP, TURN LEFT INTO PRINCE MCWAHYENZI AND TURN LEFT INTO ISIPINGO OLD MAIN ROAD, TURN RIGHT INTO RANA ROAD, TURN RIGHT INTO R102 TURN LEFT INTO PROSPECTION INDUSTRIAL AREA, PICK UP AND SET DOWN AND RETURN TO UMLAZI NORTH TAXI RANK ALONG THE SAME ROUTE IN REVERSE.
- 12.4 FROM APPROVED TAXI RANK UMLAZI STATION NORTH SIDE INTO SOKESIMBONE ROAD LEFT INTO KING DINGANE BORABORA TURN AROUND TO KING DINGANE, LEFT INTO SIBUSISO MDAKANE ROAD R1902 PICK N' DROP LEFT INTO MANGOSUTHU HIGH WAY PICK 'N DROP LEFT INTO PRINCE MSHIYENI MEMORIAL HOSPITAL, BACK TO MANGOSUTHU HIGHWAY, LEFT INTO R102, RIGHT INTO M4, LEFT INTO MOORE ROAD RIGHT INTO WARWICK AVENUE, TURN RIGHT TO WEST STREET DROP PASSENGERS ALONG WEST STREET RIGHT INTO POINT ROAD RIGHT INTO FISHER STREET, RIGHT INTO SHEPSTONE STREET, LEFT INTO PINE STREET, RIGHT INTO FIELD STREET, LEFT INTO QUEEN STREET TAXI RANK AND PROCEED TO QUEEN STREET RANK.

OR

FROM QUEEN STREET, RIGHT INTO RUSSELL STREET, LEFT INTO LEOPOLD STREET, LEFT INTO MARKET ROAD, INTO THE SERVICE ROAD BEHIND THE ENGLISH MARKET, AND PROCEED TO THE TAXI RANK.

RETURN

FROM QUEEN STREET TAXI RANK, RIGHT INTO RUSSELL STREET, LEFT INTO LEOPOLD STREET, LEFT INTO MARKET ROAD, INTO WILLIAMS ROAD, LEFT INTO MOORE ROAD, INTO INKOSI ALBERT LUTHULI FREEWAY (M4), AND PROCEED TO UMLAZI ALONG THE FORWARD ROUTE IN REVERSE.

FROM WARWICK AVENUE TAXI RANK, LEFT INTO WEST STREET, RIGHT INTO WILLIAMS ROAD, LEFT INTO MOORE ROAD, INTO INKOSI ALBERT LUTHULI FREEWAY (M4), AND PROCEED TO UMLAZI ALONG THE FORWARD ROUTE IN REVERSE NB:NO PICKING UP OF PASSENGERS IN THE CBD ON THE INWARD JOURNEY AND NO DROPPING OFF ON THE OUTWARD JOURNEY.



LGKZNG26-2018-OCT

REGION: ALL

FROM APPROVED TAXI RANK UMLAZI STATION NORTH SIDE SOKESIMBONE ROAD, LEFT INTO KING DINGANE, BORABORA TURN TO KING DINGANE INTO SIBUSISO MDAKANE ROAD BECOMING ROAD R1902, PICK 'N DROP, JOINING SOUTH COAST ROAD, EDWIN SWALES VC DRIVE, M7 RIGHT INTO SARNIA ROAD PASS ROSSBURGH, RIGHT TURN UMBILO ROAD RIGHT TURN GALE STREET TURN RIGHT INTO DALTON ROAD TO APPROVED TAXI STOP IN DALTON ROAD.

RETURN.

FROM DALTON ROAD, TURN RIGHT INTO WILLIAMS ROAD, INTO SYDNEY ROAD, INTO SARNIA, UMBILO ROAD, INTO EDWIN SWALES VC DRIVE (M7), RIGHT INTO SOUTH COAST ROAD, INTO MANGOSUTHU HIGHWAY (M30), RIGHT INTO ROAD 1902 INTO SIBUSISO MDAKANE AND PROCEED AS PER FORWARD ROUTE IN REVERSE TO UMLAZI TAXI RANK AT UMLAZI STATION NORTH SIDE.



LGKZNG26-2018-OCT

REGION: ALL

1) Application Number: APP0103961

3) Applicant: SSS MBENSE ID NO. 6805075422085

Association: DUNDEE TRANSPORT ASSOCIATION

5) Existing Licence Holder: NOT APPLICABLE

ID NO. NOT APPLICABLE

2) Gazette Number: LGKZNG26-2018-OCT

4) Applicant Address: P.O BOX 1264 DUNDEE KWAZULU-NATAL

3000

6) Existing Licence Holder Address:

NOT APPLICABLE

7) Type of application: NEW OPERATING LICENCE 8) Operating Licence Number: NOTAVAILABLE

9) Vehicle Type: MINIBUS 10) 1 X 15 (SEATED) + 0 (STANDING)

11) Region: UMZINYATHI

- 12.1 CHARTER SERVICE FROM DUNDEE TAXI ASSOCIATION TO POINT WITHIN PROVINCE OF KZN ONLY. NO PICKING UP OR SETTING DOWN OF PASSENGERS ON ROUTES.
- DUNDEE-POMEROY (VIA HELPMEKAAR) FROM DUNDEE TAXI RANK TURN RIGHT INTO SMITH STREET, PROCEED ALONG SMITH STREET, TURN RIGHT INTO VICTORIA STREET (R68), PROCEED ALONG VICTORIA STREET, LEFT INTO WILSON STREET (R33), PROCEED ALONG WILSON STREET, FOLLOW R33 TO HELPMEKAAR, FOLLOW R33 TO POMEROY, TURN INTO SHEPSTONE STREET, PROCEED ALONG SHEPSTONE STREET, TURN LEFT INTO POMEROY TAXI RANK AND RETURN ALONG THE FORWARD ROUTE IN REVERSE.
- 12.3 DUNDEE TO JOHANNESBURG:

ALTERNATIVE ROUTE 1: FROM DUNDEE TAXI RANK TURN PROCEED AS PER ROUTE ABOVE UP TO N3 AT HEIDELBERG, FOLLOW N3 TO JOHANNESBURG, TURN RIGHT INTO M2, PROCEED WITH M2 OFFRAMP INTO SIEMERT ROAD (M31), PROCEED WITH SIEMERT ROAD, INTO END STREET, PROCEED WITH END STREET OFFRAMP INTO ANDERSON STREET, PROCEED WITH ANDERSON STREET, TURN RIGHT INTO NUGGET STREET, TURN LEFT INTO COMMISSIONER STREET (R24), TURN RIGHT INTO RISSIK STREET (M9), TURN RIGHT INTO DE VILLIERS STREET, TURN LEFT INTO WANDERERS STREET, TURN LEFT INTO NOORD STREET (JOHANNESBURG RAILWAY TAXI RANK), OFFLOAD, LOAD AND RETURN ALONG THE FORWARD ROUTE IN REVERSE.

ALTERNATIVE ROUTE 2: FROM DUNDEE TAXI RANK PROCEED AS PER ROUTE ABOVE UP TO N3 AT HEIDELBERG. AT HEIDELBERG TURN RIGHT INTO N3 TOWARDS JOHANNESBURG, FOLLOW N3 TO JOHANNESBURG, TURN RIGHT INTO M2, PROCEED WITH M2 OFFRAMP INTO SIEMERT ROAD (M31), PROCEED WITH SIEMERT ROAD, INTO END STREET, INTO ANDERSON STREET, TURN RIGHT INTO NUGGET STREET, TURN RIGHT INTO COMMISSIONER STREET (R24), TURN RIGHT INTO RISSIK STREET (M9), TURN RIGHT INTO DE VILLIERS STREET, TURN LEFT WANDERERS STREET, TURN LEFT INTO NOORD STREET (JOHANNESBURG RAILWAY STATION TAXI RANK), OFFLOAD, LOAD AND RETURN ALONG FORWARD ROUTE REVERSE.

12.4 | ALTERNATIVE ROUTE/S

FROM DUNDEE TAXI RANK TURN RIGHT INTO SMITH STREET, PROCEED ALONG SMITH STREET, TURN RIGHT INTO VICTORIA STREET (R68), PROCEED ALONG VICTORIA STREET (R68), TURN RIGHT INTO KARL LANDMAN STREET, PROCEED ALONG KARL LANDMAN, TURN LEFT INTO R614, PROCEED ALONG R614, TURN LEFT INTO R602, FOLLOW R602 TO WASBANK, FOLLOW R602 TO WESSESNEK, FOLLOW R602 TO ELANDSLAAGTE, PROCEED ALONG R602, TURN LEFT INTO N11, FOLLOW N11 TO LADYSMITH, TURN LEFT INTO P32, TURN RIGHT INTO P325, PROCEED TO P544, PROCEED TO COLENSO, BYPASSING COLENSO, TURN LEFT INTO R103, PROCEED TO FRERE, TURN LEFT INTO N3, PROCEED WITH N3 TO PIETERMARITZBURG, TURN RIGHT AT BHAMBATHA (GREYTOWN ROAD) INTO CHURCH STREET, TURN LEFT INTO MASUKWANA (EAST STREET), TURN RIGHT INTO JABU NDLOVU (LOOP STREET), TURN RIGHT INTO BOSHOFF STREET, TURN LEFT INTO PIET-MARITZ STREET, TURN LEFT INTO PINE STREET TO CHURCH STREET TERMINAL NO1 (CHURCH/PINE) (KPC0031).

NEW GREYTOWN ROAD LEFT INTO BHAMBATHA (GREYTOWN ROAD) INTO CHURCH STREET, LEFT INTO MASUKWANA (EAST STREET), RIGHT INTO JABU NDLOVU (LOOP) STREET, RIGHT INTO BOSHOFF STREET, LEFT INTO PIET- MARITZ STREET, LEFT INTO PINE STREET, TO CHURCH STREET TERMINAL NO1 (CHURCH / PINE) (KPC0031), AND RETURN INTO CHURCH STREET, LEFT INTO WEST STREET, RIGHT INTO BERG STREET, RIGHT INTO EAST STREET, LEFT INTO CHURCH STREET BECOMING OLD GREYTOWN ROAD AND PROCEED ALONG THE REMAINDER OF THE FORWARD ROUTE IN REVERSE.



LGKZNG26-2018-OCT

REGION: ALL

12.5 | CONDITIONS/RESTRICTIONS

- 1. PASSENGERS MAY BE PICKED UP AND / OR SET DOWN ONLY DESIGNATED TAXI RANKS OR TAXI STOPS, WHICH SHALL EXCLUDE BUS STOPS.
- 2. ON THE INBOUND TRIP TO DURBAN, PIETERMARITZBURG, EMPANGENI, GERMISTON, VRYHEID, LADYSMITH, AND JOHANNESBURG NO PASSENGERS MAY BE PICKED UP ENROUTE FROM LEAVING THE MAGISTERIAL OF DUNDEE UNTIL REACHING THE DESTINATION RANK.
- 3. ON THE RETURN TRIP TO DUNDEE, NO PASSENGERS MAY BE SET DOWN UNTIL REACHING THE MAGISTERIAL DISTRICT OF DUNDEE.
- 4. ENTRY OR RANKING ON PRIVATE PROPERTY IS NOT PERMITTED WITHOUT THE WRITTEN PERMISSION OF THE LANDLORD, A COPY OF WHICH MUST BE SUPPLIED TO THE BOARD BEFORE UPLIFTING THE OPERATING LICENCE
- 5. WITHOUT HAVING ENTERED INTO AN AGREEMENT WITH THE OTHER OPERATORS ON A COMMON ROUTE, AS CONTEMPLATED BY SECTION 88 (2) (B) OF ACT 22 OF 2000, PICKING UP OR SETTING DOWN OF PASSENGERS ON SUCH ROUTE IS NOT PERMITTED. A COPY OF SUCH AGREEMENT MUST BE SUPPLIED TO THE BOARD.
- 6. AT RANKS, WHETHER ON-STREET OR OFF-STREET, ONLY THE TAXIS THAT CAN BE ACCOMMODATED IN THE DEMARCATED AREA MAY OCCUPY THE RANK, EXCESS VEHICLES MUST HOLD ELSEWHERE AT DESIGNATED HOLDING ARREARS.
- 7. RANK PERMITS OR LETTERS OF AUTHORITY MUST BE PRODUCED WHEN UPLIFTING, IN RESPECT OF ALL RANKS IN MUNICIPAL ARREARS, IN PARTICULAR MAJOR TOWNS AND CITIES AND IN PARTICULAR IN RESPECT OF INTER-PROVINCIAL DESTINATIONS.
- 8. THE VEHICLE MUST BE COVERED BY MOTOR VEHICLE INSURANCE AS WELL AS PERSONAL LIABILITY INSURANCE.
- 9. THE ALLOCATION OF ANY ROUTE OR PORTION OF HE ROUTE IS SUBJECT TO THE CONDITION THAT HAS BEEN APPROVED AND ALLOCATED IN GOOD FAITH AND SUCH ROUTE WILL BE INVALID SHOULD IT TRANSPIRE THAT THE ROUTE OR PORTION THEREOF WILL, OR HAS CAUSED CONFLICT DUE TO IT HAVING BEEN APPROVED BASED ON INCORRECT OR FALSE INFORMATION SUPPLIED TO THE BOARD, OR AS A RESULT OF AN ERROR. IN SUCH INSTANCE THE OPERATING LICENCE MUST BE RETURNED TO THE BOARD FOR CORRECTION.
- FROM DUNDEE TAXI RANK TURN RIGHT INTO SMITH STREET, PROCEED ALONG SMITH STREET, TURN RIGHT INTO VICTORIA STREET (R68), PROCEED ALONG VICTORIA STREET (R68), FOLLOW R68/R33, TURN RIGHT INTO R68 FOLLOW R68 TO NQUTHU, TURN RIGHT AT NQUTHU (R68), RIGHT INTO P50/3, PROCEED ALONG P50/3 TO NKANDLA TAXI RANK, OFFLOAD, LOAD, AND RETURN ALONG THE FORWARD ROUTE IN REVERSE.
- DUNDEE TO NQUTU FROM DUNDEE TAXI RANK TURN RIGHT INTO SMITH STREET, PROCEED ALONG SMITH STREET, TURN RIGHT INTO VICTORIA STREET (R68), PROCEED ALONG VICTORIA STREET (R68), FOLLOW R68/R33, TURN RIGHT INTO R68 FOLLOW R68 TO NQUTHU, TURN RIGHT AT NQUTHU (R68/P54), ACROSS P54 INTO P36/2, PROCEED ALONG P36/2 TURN LEFT INTO NQUTU TAXI RANK, OFFLOAD, LOAD AND ALONG THE FORWARD ROUTE IN REVERSE.

CONDITIONS / RESTRICTIONS

THE PICKING UP AND SETTING DOWN OF PASSENGERS ON THIS ROUTE MUST BE CONDUCTED STRICTLY AND IN ACCORDANCE WITH AGREEMENT BETWEEN DUNDEE TAXI ASSOCIATION AND NQUTHU TAXI ASSOCIATION DATED 2006. 01. 03.

THE ROUTE MAY ONLY BE ALLOCATED TO THOSE MEMBERS AND VEHICLE FOR WHICH SPECIFICALLY APPLICATION HAVE BEEN MADE AND APPROVED BY THE BOARD.

DUNDEE - DANNHAUSER FROM DUNDEE TAXI RANK TURN RIGHT INTO SMITH STREET, PROCEED ALONG SMITH STREET, TURN RIGHT INTO VICTORIA STREET (R68), PROCEED ALONG VICTORIA STREET (R68), TURN INTO KARL LANDMAN, PROCEED ALONG KARL LANDMAN STREET, FOLLOW R68 TURN RIGHT INTO R621, PROCEED ALONG R621 TO HATTINGSPRUIT, FOLLOW R621 TO DANNHAUSER, ACROSS THE BRIDGE INTO DANNHAUSER, TURN LEFT INTO MAIN STREET (R204) AND PROCEED TO DANNHAUSER TAXI RANK, OFF LOAD AND RETURN ALONG THE FORWARD ROUTE IN REVERSE.



LGKZNG26-2018-OCT

REGION: ALL

- 12.9 FROM DUNDEE TAXI RANK TURN RIGHT INTO SMITH STREET, PROCEED ALONG SMITH STREET, TURN RIGHT INTO VICTORIA STREET (R68), PROCEED ALONG VICTORIA STREET (R68), TURN RIGHT INTO KARL LANDMAN STREET, PROCEED ALONG KARL LANDMAN, FOLLOW R68 TURN RIGHT INTO R621 PROCEED ALONG R621 TO HATTINGSPRUIT, FOLLOW R621 TO DANNHAUSER, FOLLOW R621 TO N11, TURN RIGHT INTO N11, FOLLOW N11 TO NEWCASTLE OFF RAMP, LEFT TO NEWCASTLE (ALLEN STREET), PROCEED ALONG ALLEN STREET TURN LEFT INTO TERMINUS STREET, PROCEED ALONG TERMINUS STREET, TURN RIGHT INTO NEWCASTLE TAXI RANK, OFFLOAD, LOAD AND RETURN ALONG THE FORWARD ROUTE IN REVERSE.
- 12.10 DUNDEE TO LADYSMITH: FROM DUNDEE TAXI RANK TURN RIGHT INTO SMITH STREET, PROCEED ALONG SMITH STREET, TURN RIGHT INTO VICTORIA STREET (R68), PROCEED ALONG VICTORIA STREET (R68), TURN RIGHT INTO KARL LANDMAN STREET, PROCEED ALONG KARL LANDMAN STREET, TURN LEFT INTO R614, PROCEED ALONG R614, TURN LEFT INTO R602, PROCEED ALONG R602, TURN LEFT INTO N11, FOLLOW N11 TO LADYSMITH, PROCEED ALONG N11 STRAIGHT TO NEWCASTLE ROAD, PROCEED ALONG NEWCASTLE ROAD, TURN LEFT INTO WILLIS STREET, PROCEED WILLIS STREET, TURN RIGHT INTO ILLING STREET TAXI RANK, OFFLOAD ONLY. PROCEED ALONG ILLING STREET, TURN RIGHT INTO ALFRED STREET, TURN LEFT INTO CROWSHAW ROAD, PROCEED ALONG CROWSHAW ROAD, STRAIGHT INTO LYELL ROAD, PROCEED ALONG LYELL ROAD, AND TURN LEFT INTO LADYSMITH TAXI RANK, OFFLOAD, LOAD AND RETURN ALONG THE FORWARD ROUTE IN REVERSE.
- 12.11 DUNDEE TO SITHEMBILE TOWNSHIP, GLENCOE FROM DUNDEE TAXI RANK TURN RIGHT INTO SMITH STREET, PROCEED ALONG SMITH STREET, TURN RIGHT INTO VICTORIA STREET (R68), PROCEED ALONG VICTORIA STREET (R68), TURN RIGHT INTO KARL LANDMAN STREET, PROCEED ALONG KARL LANDMAN STREET, TURN LEFT INTO R614, PROCEED ALONG R614 INTO GLENCOE, TURN LEFT INTO BIGGAR STREET OR UITHOEK STREET, ACROSS MAIN STREET TO SITHEMBILE, OFFLOAD, LOAD AND RETURN ALONG THE FORWARD ROUTE IN REVERSE.
- DUNDEE TO GERMISTON ALTERNATIVE 1 FROM DUNDEE TAXI RANK TURN RIGHT INTO SMITH STREET, PROCEED ALONG SMITH STREET, TURN RIGHT INTO VICTORIA STREET (R68), PROCEED ALONG VICTORIA STREET (R68), TURN RIGHT INTO KARL LANDMAN STREET, PROCEED ALONG KARL LANDMAN STREET (R68), FOLLOW R68, TURN RIGHT INTO R621, FOLLOW TO N11 TO HATTINGSPRUIT, FOLLOW R621 TO DANNHAUSER, FOLLOW R621 TO N11, TURN RIGHT INTO N11, FOLLOW N11 TO NEWCASTLE, PROCEED THOUGH NEWCASTLE TURN LEFT INTO R34 TOWARD (MEMEL), PROCEED ALONG R34 TO MEMEL, FOLLOW R34 TO VREDE, FOLLOW R34 TO CORNELIA (R103), FOLLOW R103, FOLLOW R103 TO VILLIERS, PROCEED ALONG R103 AND TURN RIGHT INTO N3, FOLLOW N3 TO HEIDELBERG, PROCEED AND ALONG N3 TO VOSLOORUS, PROCEED WITH N3 OFF RAMP INTO BARRY MARAIS ROAD (R21/MET43), PROCEED TO BOKSBURG/VOSLOORUS TAXI RANK PROCEED ALONG BARRY MARAIS ROAD (R21/MET 43) ON RAMP, INTO N3, PROCEED WITH N3, TO N17 OFF RAMP INTO OLIVIER ROAD (M53), PROCEED WITH M53 TO GERMISTON RAILWAY STATION TAXI RANK, OFFLOAD, LOAD AND RETURN ALONG THE FORWARD ROUTE IN REVERSE.

ALTERNATIVE FROM DUNDEE TAXI RANK PROCEED AS PER ROUTE 14.1 ABOVE UP TO NEWCASTLE. BYPASS NEWCASTLE AND PROCEED ALONG N11 TO VOLKSRUS INTO LAINGSNEK STREET, PROCEED ALONG LAINGSNEK STREET, TURN LEFT INTO JOUBERT STREET, PROCEED ALONG JOUBERT STREET, TURN RIGHT INTO DAN PIENAAR STREET (R543), PROCEED ALONG DAN PIENAAR STREET, TURN RIGHT INTO R23, FOLLOW R23 TO STANDERTON (BOTHA STREET), PROCEED ALONG BOTHA STREET, TURN LEFT INTO LOMBAARD STREET, PROCEED ALONG LOMBAARD STREET, TURN LEFT INTO KROG STREET, PROCEED ALONG KROG STREET, EXIT STANDERTON ON R23, FOLLOW R23 PAST GREYLINGSTAD, FOLLOW R23 PAST BALFOUR, FOLLOW R23 TO HEIDELBERG, AT HEIDELBERG TURN RIGHT INTO N3 TOWARDS JOHANNESBURG, FOLLOW N3 TO VOSLOORUS, PROCEED WITH N3 OFF RAMP INTO BARRY MARAIS ROAD (R21/MET43), PROCEED TO BOKSBURG/VOKSLOORUS TAXI RANK, PROCEED ALONG BARRY MARAIS ROAD (R21/MET 43), ONRAMP INTO N3, PROCEED WITH N3 TO N17 INTERCHANGE, PROCEED WITH N3 RIGHT TO GERMISTON (N17 EAST), PROCEED WITH N17 OFF RAMP INTO OLIVIER ROAD (M53), PROCEED WITH M53 TO GERMISTON RAILWAY STATION TAXI RANK, OFFLOAD, LOAD AND RETURN ALONG THE FORWARD ROUTE IN REVERSE.



LGKZNG26-2018-OCT

REGION: ALL

12.13 ALTERANTIVE 1

FROM DUNDEE TAXI RANK TURN RIGHT INTO SMITH STREET, PROCEED ALONG SMITH STREET, TURN RIGHT INTO VICTORIA STREET (R68), PROCEED ALONG VICTORIA STREET (R68), TURN RIGHT INTO KARL LANDMAN STREET, PROCEED ALONG KARL LANDMAN STREET, FOLLOW R68 TURN RIGHT INTO R621 PROCEED ALONG R621 TO HATTINGSPRUIT, FOLLOW R621 TO DANNHAUSER, FOLLOW R621, TURN RIGHT INTO P38, PROCEED ALONG P38 TO ANNIEVILLE, KWAMDAKANE TAXI RANK, OFFLOAD, LOAD AND RETURN ALONG THE FORWARD ROUTE IN REVERSE.

CONDITIONS: NO PICK UP ALLOWED AT ANNIVILLE AS PER THE INSTRUCTION OF DUNDEE TAXI ASSOCIATION.

ALTERNATIVE 2

FROM DUNDEE TAXI RANK TURN RIGHT INTO SMITH STREET, PROCEED ALONG SMITH STREET, TURN RIGHT INTO VICTORIA STREET (R68), PROCEED ALONG VICTORIA STREET (R68), TURN LEFT INTO BROWNING STREET, PROCEED ALONG BROWNING STREET, TURN RIGHT INTO UNION STREET, PROCEED ALONG UNION STREET, TURN LEFT INTO ARGYLL STREET, PROCEED ALONG ARGYLL STREET TO P272 FOLLOW P272 TO ANNIEVILLE, KWAMDAKANE TAXI RANK, OFFLOAD, LOAD AND RETURN ALONG FORWARD ROUTE IN REVERSE.

12.14 DUNDEE - DURBAN ALTERNATIVE ROUTE

FROM DUNDEE TAXI RANK FOLLOW ROUTE UP TO THE N3, PROCEED WITH N3 TO CATO RIDGE, ALONG N3 OFF RAMP INTO M13, PROCEED WITH OLD MAIN ROAD (M31), TURN RIGHT INTO MOODLE STREET PINETOWN, AND OFFLOAD ONLY. PROCEED WITH MOODLE STREET, TURN RIGHT INTO OLD MAIN ROAD M31, PROCEED WITH OLD MAIN ROAD, TURN RIGHT INTO STAPPLETON ROAD (M5) PROCEED WITH STAPPLETON ROAD (M5), TURN LEFT INTO J. S. MARWICK HIGHWAY (M13), PROCEED WITH J. S. MARWICK HIGHWAY (M13) ONRAMP, INTO N3, PROCEED WITH N3 OFFRAMP INTO OLD DUTCH ROAD (M13), PROCEED WITH OLD DUTCH ROAD STRAIGHT INTO ALICE STREET, OFFLOAD ONLY AT YMCA. PROCEED WITH ALICE STREET (M4) TURN LEFT INTO ALBERT STREET, THEN UMGENI ROAD, TURN LEFT INTO CRABBLE STREET, TURN LEFT INTO OSBORNE STREET, OFFLOAD AND LOAD RETURN AS PER RETURN ROUTE BELOW AND THE REMAINDER OF THE FORWARD ROUTE IN REVERSE

ALTERNATIVE ROUTE

FROM DUNDEE TAXI RANK FOLLOW THE SAME ROUTE UP TO POMEROY, PROCEED TO TUGELA FERRY, PROCEED TO KEATS DRIFT, PROCEED TO GREYTOWN, PROCEED TO NEW HANOVER, AND PROCEED TO PIETERMARITZBURG, ENTERING ALONG NEW GREYTOWN ROAD, PROCEED WITH NEW GREYTOWN ROAD TO ONRAMP TO N3, PROCEED WITH N3, BYPASS CATO RIDGE, PROCEED ALONG N3- OFF RAMP INTO M13, LEFT INTO OLD MAIN ROAD (M31), PROCEED WITH OLD MAIN ROAD (M31), TURN RIGHT INTO MODDLE STREET PINETOWN, OFFLOAD ONLY. PROCEED WITH MOODLE STREET, TURN RIGHT INTO OLD MAID ROAD (M31), PROCEED WITH OLD MAIN ROAD M31, TURN RIGHT INTO STAPPLETON ROAD (M5) PROCEED WITH STAPPLETON ROAD (M5), TURN LEFT INTO J. S. MARWICK HIGHWAY (M13), PROCEED WITH J. S. MARWICK HIGHWAY (M13), INTO N3, PROCEED WITH N3 OFFRAMP INTO OLD DUTCH ROAD (M13), PROCEED WITH OLD DUTCH ROAD STRAIGHT INTO ALICE STREET, OFFLOAD ONLY AT YMCA. PROCEED WITH ALICE STREET (M4) TURN LEFT INTO ALBERT STREET, THEN INTO UMGENI ROAD, TURN LEFT INTO CRABBLE STREET, TURN LEFT INTO OSBORNE STREET TO OSBORNE TAXI RANK, OFFLOAD AND LOAD AND RETURN AS PER RETURN ROUTE AND THE REMAINDER OF THE FORWARD ROUTE IN REVERSE.

CONDITIONS/RESTRICTIONS NO PICKING UP OF PASSENGERS IS ALLOWED ON THE FORWARD JOURNEY, NO SETTING DOWN OF PASSENGERS IS PERMITTED ON THE RETURN JOURNEY BETWEEN DUNDEE AND DURBAN.

RETURN ROUTE FROM DURBAN TO DUNDEE FROM OSBOURNE STREET TAXI RANK INTO FIRST AVENUE JOIN EPSON ROAD, UMGENI ROAD INTO LEOPOLD STREET, CANONGATE ROAD, INTO THE WESTERN FREEWAY (N3) AND PROCEED ALONG N3 AND THE REMAINDER OF THE FORWARD ROUTE IN REVERSE.

12.15 . DUNDEE TO LIMEHILL

FROM DUNDEE TAXI RANK TURN RIGHT INTO SMITH STREET, PROCEED ALONG SMITH STREET, TURN RIGHT INTO VICTORIA STREET (R68), PROCEED ALONG VICTORIA STREET (R68), FOLLOW P33-2, PROCEED ALONG P33-2 TURN LEFT INTO P192, PROCEED ALONG P192 TURN INTO P359, FOLLOW P359 TO LIMEHILLE, UITVAL TAXI RANK, OFFLOAD, LOAD ALONG THE FORWARD ROUTE IN REVERSE.

12.16 FROM DUNDEE TAXI RANK TURN RIGHT INTO SMITH STREET, PROCEED ALONG SMITH STREET, PROCEED ALONG SMITH STREET, TURN RIGHT INTO VICTORIA STREET (R68), TURN LEFT INTO CONRHILL STREET, AND PROCEED ALONG CORNHILL STREET STRAIGHT INTO SIBONGILE. OFFLOAD, LOAD AND RETURN ALONG THE FORWARD ROUTE IN REVERSE.



LGKZNG26-2018-OCT

REGION: ALL

12.17 2. DUNDEE TO RORKE DRIFT (VIA BON DOU/DE WAAL).

FROM DUNDEE TAXI RANK TURN RIGHT INTO SMITH STREET, PROCEED ALONG SMITH STREET, TURN RIGHT INTO VICTORIA STREET (R68), PROCEED ALONG VICTORIA STREET (R68), TURN LEFT INTO WILSON STREET (R33), PROCEED ALONG WILSON STREET, FOLLOW R33, TURN LEFT INTO P190 (VIA BON DOU) PROCEED ALONG P190 TO RORKE DRIFT, SHIYANE MISSION, OFF LOAD, LOAD AND RETURN ALONG THE FORWARD ROUTE IN REVERSAL.

3. DUNDEE - POMEROY (VIA HELPMEKAAR).

FROM DUNDEE TAXI RANK TURN RIGHT INTO SMITH STREET, PROCEED ALONG SMITH STREET, TURN RIGHT INTO VICTORIA STREET (R68), PROCEED ALONG VICTORIA STREET, LEFT INTO WILSON STREET (R33), PROCEED ALONG WILSON STREET, FOLLOW R33 TO HELPMEKAAR, FOLLOW R33 TO POMEROY, TURN INTO SHEPSTONE STREET, PROCEED ALONG SHEPSTONE STREET, TURN LEFT INTO POMEROY TAXI RANK AND RETURN ALONG THE FORWARD ROUTE IN REVERSE.

- 12.18 FROM DUNDEE TAXI RANK RIGHT INTO SMITH STREET, PROCEED ALONG SMITH STREET, TURN RIGHT INTO VICTORIA STREET (R68), PROCEED ALONG VICTORIA STREET (R68), FOLLOW P33-2, PROCEED ALONG P33-2 TO WASBANK, PROCEED ALONG P33-2, TURN LEFT INTO STATION STREET, WASBANK TAXI RANK, OFFLOAD, LOAD, RETURN ALONG THE FORWARD ROUTE IN REVERSE.
- 12.19 FROM DUNDEE TAXI RANK TURN RIGHT INTO SMITH STREET, PROCEED ALONG SMITH STREET, TURN LEFT INTO VICTORIA STREET (R68), PROCEED WITH R68/33 BECOMING R33, PROCEED WITH R33(P34-3) TO VRYHEID TOWN STRAIGHT INTO CHURCH STREET, TURN RIGHT INTO VRYHEID TAXI RANK, OFFLOAD ONLY. FROM VRYHEID TAXI RANK TURN LEFT INTO CHURCH STREET, PROCEED ALONG CHURCH STREET STRAIGHT INTO STRETCH CRESCENT, TURN LEFT INTO RAILWAY STATION TAXI RANK, AND OFFLOAD ONLY. FROM RAILWAY STATION TAXI RANK TURN RIGHT INTO STRECH CRESCENT, PROCEED INTO CHURCH STREET, TURN RIGHT INTO VRYHEID TAXI RANK, LOAD ONLY AND RETURN ALONG CHURCH STREET, INTO R33 AND PROCEED ALONG THE REMAINDER OF THE FORWARD ROUTE IN REVERSE
- 12.20 FROM DUNDEE TAXI RANK TURN RIGHT INTO SMITH STREET, PROCEED ALONG SMITH STREET, PROCEED ALONG SMITH STREET, TURN RIGHT INTO VICTORIA STREET (R68), TURN LEFT INTO CORPORATION STREET, PROCEED STRAIGHT INTO DUNDEE HOSPITAL, OFFLOAD, LOAD AND RETURN ALONG FORWARD ROUTE IN REVERSE.
- 12.21 FROM DUNDEE TAXI RANK TURN RIGHT INTO SMITH STREET, PROCEED ALONG SMITH STREET, TURN RIGHT INTO VICTORIA STREET (R68), AND TURN RIGHT INTO STRATHMORE, OFFLOAD, LOAD AND RETURN ALONG FORWARD ROUTE IN REVERSE.
- 12.22 FROM DUNDEE TAXI RANK TURN RIGHT INTO SMITH STREET, PROCEED ALONG SMITH STREET, TURN RIGHT INTO VICTORIA STREET (R68), TURN RIGHT INTO HAJEE JAMAL STREET, PROCEED ALONG HAJEE JAMAL STREET, AND TURN RIGHT INTO PEACEVALE, OFFLOAD AND LOAD. PROCEED WITH HAJEE JAMAL STREET INTO FORESTDALE, OFFLOAD, LOAD. FROM FORESTDALE TURN RIGHT INTO COMMERCIAL STREET, PROCEED ALONG COMMERCIAL STREET STRAIGHT INTO WILSON STREET, PROCEED ALONG WILSON STREET, TURN RIGHT INTO VICTORIA STREET (R68), PROCEED ALONG VICTORIA STREET (R68), AND TURN LEFT INTO TAXI RANK.
- 12.23 9.5. PEACEVALE / FORESTDALE.

FROM DUNDEE TAXI RANK TURN RIGHT INTO SMITH STREET, PROCEED ALONG SMITH STREET, TURN LEFT INTO VICTORIA STREET (R68), TURN LEFT INTO BROWNING STREET, AND PROCEED ALONG BROWNING STREET STRAIGHT INTO MPATI ROAD, OFFLOAD, LOAD. FROM MPATI ROAD TURN RIGHT INTO UNION STREET, PROCEED ALONG UNION STREET, TURN LEFT INTO KARL LANDMAN STREET TO PICK N PAY CENTRE, OFFLOAD, LOAD. PROCEED ALONG KARL LANDMAN STREET, TURN LEFT INTO BEACONSFIELD STREET TO SPAR, OFFLOAD, LOAD.



LGKZNG26-2018-OCT

REGION: ALL

12.24 FROM DUNDEE TAXI RANK TURN RIGHT INTO SMITH STREET, PROCEED ALONG SMITH STREET, TURN RIGHT INTO VICTORIA STREET (R68), PROCEED ALONG VICTORIA STREET (R68), FOLLOW R68/R33, TURN RIGHT INTO R68, FOLLOW R68 TO NQUTHU, PROCEED ALONG R68 TO BABANANGO, FOLLOW R68 UP TO R34, TURN RIGHT INTO R34, FOLLOW R34 TO MELMOTH, FOLLOW R34 TO NKWALENI, TURN LEFT TOWARDS EMPANGENI (R34), PROCEED ALONG R34 TO EMPANGENI, STRAIGHT INTO MAIN ROAD, TURN RIGHT INTO WEIGHTMAN STREET TAXI RANK, OFFLOAD, LOAD AND RETURN ALONG THE FORWARD ROUTE IN REVERSE.

ALTERNATIVE

FROM DUNDEE TAXI RANK TURN RIGHT INTO SMITH STREET, PROCEED ALONG SMITH STREET, TURN LEFT INTO VICTORIA STREET (R68), PROCEED ALONG VICTORIA STREET (R68), FOLLOW R68/R33 TO VRYHEID, TURN RIGHT INTO VRYHEID BYPASS (R34) PROCEED ALONG R34 TOWARDS ULUNDI (R34), INTO R66, AND PROCEED TO ULUNDI TAXI RANK, OFFLOAD ONLY. FROM ULUNDI TAXI RANK RETURN TO R34, FOLLOW R34 TO MELMOTH, FOLLOW R34 TO NKWALENI, TURN LEFT TOWARDS EMPANGENI (R34), PROCEED ALONG R34 TO EMPANGENI STRAIGHT INTO MAIN ROAD, TURN RIGHT INTO WEIGHTMAN STREET TAXI RANK, OFFLOAD, LOAD AND RETURN ALONG THE FORWARD ROUTE IN REVERSE.

- 12.25 FROM DUNDEE TAXI RANK TURN RIGHT INTO SMITH, PROCEED ALONG SMITH STREET, TURN RIGHT INTO VICTORIA STREET (R68), PROCEED ALONG VICTORIA STREET, LEFT INTO WILSON STREET (R33), PROCEED ALONG WILSON STREET, FOLLOW R33 TO HELPMEKAAR, FOLLOW R33 TO POMEROY PROCEED ALONG PASS POMEROY FOLLOW R33 TO TUGELA FERRY TAXI RANK AND RETURN ALONG ROUTE IN REVERSE.
- 12.26 DUNDEE TO STRATHFORD FARM

FROM DUNDEE TAXI RANK TURN RIGHT INTO SMITH STREET, FROM SMITH STREET TURN LEFT INTO COMMERCIAL STREET FOLLOW R33 TO STRATHFORD FARM AND RETURN WITH PASSENGERS USING THE SAME ROUTE.



LGKZNG26-2018-OCT

REGION: ALL

1) Application Number: APP0103964

3) Applicant: S ZWANE ID NO. 8703025426082

Association: DUNDEE TRANSPORT ASSOCIATION

5) Existing Licence Holder: NOT APPLICABLE

ID NO. NOT APPLICABLE

2) Gazette Number: LGKZNG26-2018-OCT

4) Applicant Address: P.O BOX 1264 DUNDEE

6) Existing Licence Holder Address:

NOT APPLICABLE

7) Type of application: NEW OPERATING LICENCE 8) Operating Licence Number: NOTAVAILABLE

9) Vehicle Type: MINIBUS 10) 1 X 15 (SEATED) + 0 (STANDING)

11) Region: UMZINYATHI

12.1 CHARTER SERVICE FROM DUNDEE TAXI ASSOCIATION TO POINT WITHIN PROVINCE OF KZN ONLY. NO PICKING UP OR SETTING DOWN OF PASSENGERS ON ROUTES.

DUNDEE-POMEROY (VIA HELPMEKAAR) FROM DUNDEE TAXI RANK TURN RIGHT INTO SMITH STREET, PROCEED ALONG SMITH STREET, TURN RIGHT INTO VICTORIA STREET (R68), PROCEED ALONG VICTORIA STREET, LEFT INTO WILSON STREET (R33), PROCEED ALONG WILSON STREET, FOLLOW R33 TO HELPMEKAAR, FOLLOW R33 TO POMEROY, TURN INTO SHEPSTONE STREET, PROCEED ALONG SHEPSTONE STREET, TURN LEFT INTO POMEROY TAXI RANK AND RETURN ALONG THE FORWARD ROUTE IN REVERSE.

12.3 DUNDEE TO JOHANNESBURG:

ALTERNATIVE ROUTE 1: FROM DUNDEE TAXI RANK TURN PROCEED AS PER ROUTE ABOVE UP TO N3 AT HEIDELBERG, FOLLOW N3 TO JOHANNESBURG, TURN RIGHT INTO M2, PROCEED WITH M2 OFFRAMP INTO SIEMERT ROAD (M31), PROCEED WITH SIEMERT ROAD, INTO END STREET, PROCEED WITH END STREET OFFRAMP INTO ANDERSON STREET, PROCEED WITH ANDERSON STREET, TURN RIGHT INTO NUGGET STREET, TURN LEFT INTO COMMISSIONER STREET (R24), TURN RIGHT INTO RISSIK STREET (M9), TURN RIGHT INTO DE VILLIERS STREET, TURN LEFT INTO WANDERERS STREET, TURN LEFT INTO NOORD STREET (JOHANNESBURG RAILWAY TAXI RANK), OFFLOAD, LOAD AND RETURN ALONG THE FORWARD ROUTE IN REVERSE.

ALTERNATIVE ROUTE 2: FROM DUNDEE TAXI RANK PROCEED AS PER ROUTE ABOVE UP TO N3 AT HEIDELBERG. AT HEIDELBERG TURN RIGHT INTO N3 TOWARDS JOHANNESBURG, FOLLOW N3 TO JOHANNESBURG, TURN RIGHT INTO M2, PROCEED WITH M2 OFFRAMP INTO SIEMERT ROAD (M31), PROCEED WITH SIEMERT ROAD, INTO END STREET, INTO ANDERSON STREET, TURN RIGHT INTO NUGGET STREET, TURN RIGHT INTO COMMISSIONER STREET (R24), TURN RIGHT INTO RISSIK STREET (M9), TURN RIGHT INTO DE VILLIERS STREET, TURN LEFT WANDERERS STREET, TURN LEFT INTO NOORD STREET (JOHANNESBURG RAILWAY STATION TAXI RANK), OFFLOAD, LOAD AND RETURN ALONG FORWARD ROUTE REVERSE.

12.4 ALTERNATIVE ROUTE/S

FROM DUNDEE TAXI RANK TURN RIGHT INTO SMITH STREET, PROCEED ALONG SMITH STREET, TURN RIGHT INTO VICTORIA STREET (R68), PROCEED ALONG VICTORIA STREET (R68), TURN RIGHT INTO KARL LANDMAN STREET, PROCEED ALONG KARL LANDMAN, TURN LEFT INTO R614, PROCEED ALONG R614, TURN LEFT INTO R602, FOLLOW R602 TO WASBANK, FOLLOW R602 TO WESSESNEK, FOLLOW R602 TO ELANDSLAAGTE, PROCEED ALONG R602, TURN LEFT INTO N11, FOLLOW N11 TO LADYSMITH, TURN LEFT INTO P32, TURN RIGHT INTO P325, PROCEED TO P544, PROCEED TO COLENSO, BYPASSING COLENSO, TURN LEFT INTO R103, PROCEED TO FRERE, TURN LEFT INTO N3, PROCEED WITH N3 TO PIETERMARITZBURG, TURN RIGHT AT BHAMBATHA (GREYTOWN ROAD) INTO CHURCH STREET, TURN LEFT INTO MASUKWANA (EAST STREET), TURN RIGHT INTO JABU NDLOVU (LOOP STREET), TURN RIGHT INTO BOSHOFF STREET, TURN LEFT INTO PIET-MARITZ STREET, TURN LEFT INTO PINE STREET TO CHURCH STREET TERMINAL NO1 (CHURCH/ PINE) (KPC0031). NEW GREYTOWN ROAD LEFT INTO BHAMBATHA (GREYTOWN ROAD) INTO CHURCH STREET, LEFT INTO MASUKWANA (EAST STREET), RIGHT INTO JABU NDLOVU (LOOP) STREET, RIGHT INTO BOSHOFF STREET, LEFT INTO PIET- MARITZ STREET, LEFT INTO PINE STREET, TO CHURCH STREET TERMINAL NO1 (CHURCH / PINE) (KPC0031), AND RETURN INTO CHURCH STREET, LEFT INTO WEST STREET, RIGHT INTO BERG STREET, RIGHT INTO EAST STREET, LEFT INTO CHURCH STREET BECOMING OLD GREYTOWN ROAD AND PROCEED ALONG THE REMAINDER OF THE FORWARD ROUTE IN REVERSE.



LGKZNG26-2018-OCT

REGION: ALL

12.5 | CONDITIONS/RESTRICTIONS

- 1. PASSENGERS MAY BE PICKED UP AND / OR SET DOWN ONLY DESIGNATED TAXI RANKS OR TAXI STOPS, WHICH SHALL EXCLUDE BUS STOPS.
- 2. ON THE INBOUND TRIP TO DURBAN, PIETERMARITZBURG, EMPANGENI, GERMISTON, VRYHEID, LADYSMITH, AND JOHANNESBURG NO PASSENGERS MAY BE PICKED UP ENROUTE FROM LEAVING THE MAGISTERIAL OF DUNDEE UNTIL REACHING THE DESTINATION RANK.
- 3. ON THE RETURN TRIP TO DUNDEE, NO PASSENGERS MAY BE SET DOWN UNTIL REACHING THE MAGISTERIAL DISTRICT OF DUNDEE.
- 4. ENTRY OR RANKING ON PRIVATE PROPERTY IS NOT PERMITTED WITHOUT THE WRITTEN PERMISSION OF THE LANDLORD, A COPY OF WHICH MUST BE SUPPLIED TO THE BOARD BEFORE UPLIFTING THE OPERATING LICENCE
- 5. WITHOUT HAVING ENTERED INTO AN AGREEMENT WITH THE OTHER OPERATORS ON A COMMON ROUTE, AS CONTEMPLATED BY SECTION 88 (2) (B) OF ACT 22 OF 2000, PICKING UP OR SETTING DOWN OF PASSENGERS ON SUCH ROUTE IS NOT PERMITTED. A COPY OF SUCH AGREEMENT MUST BE SUPPLIED TO THE BOARD.
- 6. AT RANKS, WHETHER ON-STREET OR OFF-STREET, ONLY THE TAXIS THAT CAN BE ACCOMMODATED IN THE DEMARCATED AREA MAY OCCUPY THE RANK, EXCESS VEHICLES MUST HOLD ELSEWHERE AT DESIGNATED HOLDING ARREARS.
- 7. RANK PERMITS OR LETTERS OF AUTHORITY MUST BE PRODUCED WHEN UPLIFTING, IN RESPECT OF ALL RANKS IN MUNICIPAL ARREARS, IN PARTICULAR MAJOR TOWNS AND CITIES AND IN PARTICULAR IN RESPECT OF INTER-PROVINCIAL DESTINATIONS.
- 8. THE VEHICLE MUST BE COVERED BY MOTOR VEHICLE INSURANCE AS WELL AS PERSONAL LIABILITY INSURANCE.
- 9. THE ALLOCATION OF ANY ROUTE OR PORTION OF HE ROUTE IS SUBJECT TO THE CONDITION THAT HAS BEEN APPROVED AND ALLOCATED IN GOOD FAITH AND SUCH ROUTE WILL BE INVALID SHOULD IT TRANSPIRE THAT THE ROUTE OR PORTION THEREOF WILL, OR HAS CAUSED CONFLICT DUE TO IT HAVING BEEN APPROVED BASED ON INCORRECT OR FALSE INFORMATION SUPPLIED TO THE BOARD, OR AS A RESULT OF AN ERROR. IN SUCH INSTANCE THE OPERATING LICENCE MUST BE RETURNED TO THE BOARD FOR CORRECTION.
- FROM DUNDEE TAXI RANK TURN RIGHT INTO SMITH STREET, PROCEED ALONG SMITH STREET, TURN RIGHT INTO VICTORIA STREET (R68), PROCEED ALONG VICTORIA STREET (R68), FOLLOW R68/R33, TURN RIGHT INTO R68 FOLLOW R68 TO NQUTHU, TURN RIGHT AT NQUTHU (R68), RIGHT INTO P50/3, PROCEED ALONG P50/3 TO NKANDLA TAXI RANK, OFFLOAD, LOAD, AND RETURN ALONG THE FORWARD ROUTE IN REVERSE.
- DUNDEE TO NQUTU FROM DUNDEE TAXI RANK TURN RIGHT INTO SMITH STREET, PROCEED ALONG SMITH STREET, TURN RIGHT INTO VICTORIA STREET (R68), PROCEED ALONG VICTORIA STREET (R68), FOLLOW R68/R33, TURN RIGHT INTO R68 FOLLOW R68 TO NQUTHU, TURN RIGHT AT NQUTHU (R68/P54), ACROSS P54 INTO P36/2, PROCEED ALONG P36/2 TURN LEFT INTO NQUTU TAXI RANK, OFFLOAD, LOAD AND ALONG THE FORWARD ROUTE IN REVERSE.

CONDITIONS / RESTRICTIONS

THE PICKING UP AND SETTING DOWN OF PASSENGERS ON THIS ROUTE MUST BE CONDUCTED STRICTLY AND IN ACCORDANCE WITH AGREEMENT BETWEEN DUNDEE TAXI ASSOCIATION AND NQUTHU TAXI ASSOCIATION DATED 2006. 01. 03.

THE ROUTE MAY ONLY BE ALLOCATED TO THOSE MEMBERS AND VEHICLE FOR WHICH SPECIFICALLY APPLICATION HAVE BEEN MADE AND APPROVED BY THE BOARD.

DUNDEE - DANNHAUSER FROM DUNDEE TAXI RANK TURN RIGHT INTO SMITH STREET, PROCEED ALONG SMITH STREET, TURN RIGHT INTO VICTORIA STREET (R68), PROCEED ALONG VICTORIA STREET (R68), TURN INTO KARL LANDMAN, PROCEED ALONG KARL LANDMAN STREET, FOLLOW R68 TURN RIGHT INTO R621, PROCEED ALONG R621 TO HATTINGSPRUIT, FOLLOW R621 TO DANNHAUSER, ACROSS THE BRIDGE INTO DANNHAUSER, TURN LEFT INTO MAIN STREET (R204) AND PROCEED TO DANNHAUSER TAXI RANK, OFF LOAD AND RETURN ALONG THE FORWARD ROUTE IN REVERSE.



LGKZNG26-2018-OCT

REGION: ALL

- FROM DUNDEE TAXI RANK TURN RIGHT INTO SMITH STREET, PROCEED ALONG SMITH STREET, TURN RIGHT INTO VICTORIA STREET (R68), PROCEED ALONG VICTORIA STREET (R68), TURN RIGHT INTO KARL LANDMAN STREET, PROCEED ALONG KARL LANDMAN, FOLLOW R68 TURN RIGHT INTO R621 PROCEED ALONG R621 TO HATTINGSPRUIT, FOLLOW R621 TO DANNHAUSER, FOLLOW R621 TO N11, TURN RIGHT INTO N11, FOLLOW N11 TO NEWCASTLE OFF RAMP, LEFT TO NEWCASTLE (ALLEN STREET), PROCEED ALONG ALLEN STREET TURN LEFT INTO TERMINUS STREET, PROCEED ALONG TERMINUS STREET, TURN RIGHT INTO NEWCASTLE TAXI RANK, OFFLOAD, LOAD AND RETURN ALONG THE FORWARD ROUTE IN REVERSE.
- 12.10 DUNDEE TO LADYSMITH: FROM DUNDEE TAXI RANK TURN RIGHT INTO SMITH STREET, PROCEED ALONG SMITH STREET, TURN RIGHT INTO VICTORIA STREET (R68), PROCEED ALONG VICTORIA STREET (R68), TURN RIGHT INTO KARL LANDMAN STREET, PROCEED ALONG KARL LANDMAN STREET, TURN LEFT INTO R614, PROCEED ALONG R614, TURN LEFT INTO R602, PROCEED ALONG R602, TURN LEFT INTO N11, FOLLOW N11 TO LADYSMITH, PROCEED ALONG N11 STRAIGHT TO NEWCASTLE ROAD, PROCEED ALONG NEWCASTLE ROAD, TURN LEFT INTO WILLIS STREET, PROCEED WILLIS STREET, TURN RIGHT INTO ILLING STREET TAXI RANK, OFFLOAD ONLY. PROCEED ALONG ILLING STREET, TURN RIGHT INTO ALFRED STREET, TURN LEFT INTO CROWSHAW ROAD, PROCEED ALONG CROWSHAW ROAD, STRAIGHT INTO LYELL ROAD, PROCEED ALONG LYELL ROAD, AND TURN LEFT INTO LADYSMITH TAXI RANK, OFFLOAD, LOAD AND RETURN ALONG THE FORWARD ROUTE IN REVERSE.
- 12.11 DUNDEE TO SITHEMBILE TOWNSHIP, GLENCOE FROM DUNDEE TAXI RANK TURN RIGHT INTO SMITH STREET, PROCEED ALONG SMITH STREET, TURN RIGHT INTO VICTORIA STREET (R68), PROCEED ALONG VICTORIA STREET (R68), TURN RIGHT INTO KARL LANDMAN STREET, PROCEED ALONG KARL LANDMAN STREET, TURN LEFT INTO R614, PROCEED ALONG R614 INTO GLENCOE, TURN LEFT INTO BIGGAR STREET OR UITHOEK STREET, ACROSS MAIN STREET TO SITHEMBILE, OFFLOAD, LOAD AND RETURN ALONG THE FORWARD ROUTE IN REVERSE.
- DUNDEE TO GERMISTON ALTERNATIVE 1 FROM DUNDEE TAXI RANK TURN RIGHT INTO SMITH STREET, PROCEED ALONG SMITH STREET, TURN RIGHT INTO VICTORIA STREET (R68), PROCEED ALONG VICTORIA STREET (R68), TURN RIGHT INTO KARL LANDMAN STREET, PROCEED ALONG KARL LANDMAN STREET (R68), FOLLOW R68, TURN RIGHT INTO R621, FOLLOW TO N11 TO HATTINGSPRUIT, FOLLOW R621 TO DANNHAUSER, FOLLOW R621 TO N11, TURN RIGHT INTO N11, FOLLOW N11 TO NEWCASTLE, PROCEED THOUGH NEWCASTLE TURN LEFT INTO R34 TOWARD (MEMEL), PROCEED ALONG R34 TO MEMEL, FOLLOW R34 TO VREDE, FOLLOW R34 TO CORNELIA (R103), FOLLOW R103, FOLLOW R103 TO VILLIERS, PROCEED ALONG R103 AND TURN RIGHT INTO N3, FOLLOW N3 TO HEIDELBERG, PROCEED AND ALONG N3 TO VOSLOORUS, PROCEED WITH N3 OFF RAMP INTO BARRY MARAIS ROAD (R21/MET43), PROCEED TO BOKSBURG/VOSLOORUS TAXI RANK PROCEED ALONG BARRY MARAIS ROAD (R21/MET43) ON RAMP, INTO N3, PROCEED WITH N3, TO N17 OFF RAMP INTO OLIVIER ROAD (M53), PROCEED WITH M53 TO GERMISTON RAILWAY STATION TAXI RANK, OFFLOAD, LOAD AND RETURN ALONG THE FORWARD ROUTE IN REVERSE.

ALTERNATIVE FROM DUNDEE TAXI RANK PROCEED AS PER ROUTE 14.1 ABOVE UP TO NEWCASTLE. BYPASS NEWCASTLE AND PROCEED ALONG N11 TO VOLKSRUS INTO LAINGSNEK STREET, PROCEED ALONG LAINGSNEK STREET, TURN LEFT INTO JOUBERT STREET, PROCEED ALONG JOUBERT STREET, TURN RIGHT INTO DAN PIENAAR STREET (R543), PROCEED ALONG DAN PIENAAR STREET, TURN RIGHT INTO R23, FOLLOW R23 TO STANDERTON (BOTHA STREET), PROCEED ALONG BOTHA STREET, TURN LEFT INTO LOMBAARD STREET, PROCEED ALONG LOMBAARD STREET, TURN LEFT INTO KROG STREET, PROCEED ALONG KROG STREET, EXIT STANDERTON ON R23, FOLLOW R23 PAST GREYLINGSTAD, FOLLOW R23 PAST BALFOUR, FOLLOW R23 TO HEIDELBERG, AT HEIDELBERG TURN RIGHT INTO N3 TOWARDS JOHANNESBURG, FOLLOW N3 TO VOSLOORUS, PROCEED WITH N3 OFF RAMP INTO BARRY MARAIS ROAD (R21/MET43), PROCEED TO BOKSBURG/VOKSLOORUS TAXI RANK, PROCEED ALONG BARRY MARAIS ROAD (R21/MET 43), ONRAMP INTO N3, PROCEED WITH N3 TO N17 INTERCHANGE, PROCEED WITH N3 RIGHT TO GERMISTON (N17 EAST), PROCEED WITH N17 OFF RAMP INTO OLIVIER ROAD (M53), PROCEED WITH M53 TO GERMISTON RAILWAY STATION TAXI RANK, OFFLOAD, LOAD AND RETURN ALONG THE FORWARD ROUTE IN REVERSE.



LGKZNG26-2018-OCT

REGION: ALL

12.13 ALTERANTIVE 1

FROM DUNDEE TAXI RANK TURN RIGHT INTO SMITH STREET, PROCEED ALONG SMITH STREET, TURN RIGHT INTO VICTORIA STREET (R68), PROCEED ALONG VICTORIA STREET (R68), TURN RIGHT INTO KARL LANDMAN STREET, PROCEED ALONG KARL LANDMAN STREET, FOLLOW R68 TURN RIGHT INTO R621 PROCEED ALONG R621 TO HATTINGSPRUIT, FOLLOW R621 TO DANNHAUSER, FOLLOW R621, TURN RIGHT INTO P38, PROCEED ALONG P38 TO ANNIEVILLE, KWAMDAKANE TAXI RANK, OFFLOAD, LOAD AND RETURN ALONG THE FORWARD ROUTE IN REVERSE.

CONDITIONS: NO PICK UP ALLOWED AT ANNIVILLE AS PER THE INSTRUCTION OF DUNDEE TAXI ASSOCIATION.

ALTERNATIVE 2

FROM DUNDEE TAXI RANK TURN RIGHT INTO SMITH STREET, PROCEED ALONG SMITH STREET, TURN RIGHT INTO VICTORIA STREET (R68), PROCEED ALONG VICTORIA STREET (R68), TURN LEFT INTO BROWNING STREET, PROCEED ALONG BROWNING STREET, TURN RIGHT INTO UNION STREET, PROCEED ALONG UNION STREET, TURN LEFT INTO ARGYLL STREET, PROCEED ALONG ARGYLL STREET TO P272 FOLLOW P272 TO ANNIEVILLE, KWAMDAKANE TAXI RANK, OFFLOAD, LOAD AND RETURN ALONG FORWARD ROUTE IN REVERSE.

12.14 DUNDEE - DURBAN ALTERNATIVE ROUTE

FROM DUNDEE TAXI RANK FOLLOW ROUTE UP TO THE N3, PROCEED WITH N3 TO CATO RIDGE, ALONG N3 OFF RAMP INTO M13, PROCEED WITH OLD MAIN ROAD (M31), TURN RIGHT INTO MOODLE STREET PINETOWN, AND OFFLOAD ONLY. PROCEED WITH MOODLE STREET, TURN RIGHT INTO OLD MAIN ROAD M31, PROCEED WITH OLD MAIN ROAD, TURN RIGHT INTO STAPPLETON ROAD (M5) PROCEED WITH STAPPLETON ROAD (M5), TURN LEFT INTO J. S. MARWICK HIGHWAY (M13), PROCEED WITH J. S. MARWICK HIGHWAY (M13) ONRAMP, INTO N3, PROCEED WITH N3 OFFRAMP INTO OLD DUTCH ROAD (M13), PROCEED WITH OLD DUTCH ROAD STRAIGHT INTO ALICE STREET, OFFLOAD ONLY AT YMCA. PROCEED WITH ALICE STREET (M4) TURN LEFT INTO ALBERT STREET, THEN UMGENI ROAD, TURN LEFT INTO CRABBLE STREET, TURN LEFT INTO OSBORNE STREET, OFFLOAD AND LOAD RETURN AS PER RETURN ROUTE BELOW AND THE REMAINDER OF THE FORWARD ROUTE IN REVERSE

ALTERNATIVE ROUTE

FROM DUNDEE TAXI RANK FOLLOW THE SAME ROUTE UP TO POMEROY, PROCEED TO TUGELA FERRY, PROCEED TO KEATS DRIFT, PROCEED TO GREYTOWN, PROCEED TO NEW HANOVER, AND PROCEED TO PIETERMARITZBURG, ENTERING ALONG NEW GREYTOWN ROAD, PROCEED WITH NEW GREYTOWN ROAD TO ONRAMP TO N3, PROCEED WITH N3, BYPASS CATO RIDGE, PROCEED ALONG N3- OFF RAMP INTO M13, LEFT INTO OLD MAIN ROAD (M31), PROCEED WITH OLD MAIN ROAD (M31), TURN RIGHT INTO MODDLE STREET PINETOWN, OFFLOAD ONLY. PROCEED WITH MOODLE STREET, TURN RIGHT INTO OLD MAID ROAD (M31), PROCEED WITH OLD MAIN ROAD M31, TURN RIGHT INTO STAPPLETON ROAD (M5) PROCEED WITH STAPPLETON ROAD (M5), TURN LEFT INTO J. S. MARWICK HIGHWAY (M13), PROCEED WITH J. S. MARWICK HIGHWAY (M13), INTO N3, PROCEED WITH N3 OFFRAMP INTO OLD DUTCH ROAD (M13), PROCEED WITH OLD DUTCH ROAD STRAIGHT INTO ALICE STREET, OFFLOAD ONLY AT YMCA. PROCEED WITH ALICE STREET (M4) TURN LEFT INTO ALBERT STREET, THEN INTO UMGENI ROAD, TURN LEFT INTO CRABBLE STREET, TURN LEFT INTO OSBORNE STREET TO OSBORNE TAXI RANK, OFFLOAD AND LOAD AND RETURN AS PER RETURN ROUTE AND THE REMAINDER OF THE FORWARD ROUTE IN REVERSE.

CONDITIONS/RESTRICTIONS NO PICKING UP OF PASSENGERS IS ALLOWED ON THE FORWARD JOURNEY, NO SETTING DOWN OF PASSENGERS IS PERMITTED ON THE RETURN JOURNEY BETWEEN DUNDEE AND DURBAN.

RETURN ROUTE FROM DURBAN TO DUNDEE FROM OSBOURNE STREET TAXI RANK INTO FIRST AVENUE JOIN EPSON ROAD, UMGENI ROAD INTO LEOPOLD STREET, CANONGATE ROAD, INTO THE WESTERN FREEWAY (N3) AND PROCEED ALONG N3 AND THE REMAINDER OF THE FORWARD ROUTE IN REVERSE.

12.15 . DUNDEE TO LIMEHILL

FROM DUNDEE TAXI RANK TURN RIGHT INTO SMITH STREET, PROCEED ALONG SMITH STREET, TURN RIGHT INTO VICTORIA STREET (R68), PROCEED ALONG VICTORIA STREET (R68), FOLLOW P33-2, PROCEED ALONG P33-2 TURN LEFT INTO P192, PROCEED ALONG P192 TURN INTO P359, FOLLOW P359 TO LIMEHILLE, UITVAL TAXI RANK, OFFLOAD, LOAD ALONG THE FORWARD ROUTE IN REVERSE.

12.16 FROM DUNDEE TAXI RANK TURN RIGHT INTO SMITH STREET, PROCEED ALONG SMITH STREET, PROCEED ALONG SMITH STREET, TURN RIGHT INTO VICTORIA STREET (R68), TURN LEFT INTO CONRHILL STREET, AND PROCEED ALONG CORNHILL STREET STRAIGHT INTO SIBONGILE. OFFLOAD, LOAD AND RETURN ALONG THE FORWARD ROUTE IN REVERSE.



LGKZNG26-2018-OCT

REGION: ALL

12.17 2. DUNDEE TO RORKE DRIFT (VIA BON DOU/DE WAAL).

FROM DUNDEE TAXI RANK TURN RIGHT INTO SMITH STREET, PROCEED ALONG SMITH STREET, TURN RIGHT INTO VICTORIA STREET (R68), PROCEED ALONG VICTORIA STREET (R68), TURN LEFT INTO WILSON STREET (R33), PROCEED ALONG WILSON STREET, FOLLOW R33, TURN LEFT INTO P190 (VIA BON DOU) PROCEED ALONG P190 TO RORKE DRIFT, SHIYANE MISSION, OFF LOAD, LOAD AND RETURN ALONG THE FORWARD ROUTE IN REVERSAL.

3. DUNDEE - POMEROY (VIA HELPMEKAAR).

FROM DUNDEE TAXI RANK TURN RIGHT INTO SMITH STREET, PROCEED ALONG SMITH STREET, TURN RIGHT INTO VICTORIA STREET (R68), PROCEED ALONG VICTORIA STREET, LEFT INTO WILSON STREET (R33), PROCEED ALONG WILSON STREET, FOLLOW R33 TO HELPMEKAAR, FOLLOW R33 TO POMEROY, TURN INTO SHEPSTONE STREET, PROCEED ALONG SHEPSTONE STREET, TURN LEFT INTO POMEROY TAXI RANK AND RETURN ALONG THE FORWARD ROUTE IN REVERSE.

- 12.18 FROM DUNDEE TAXI RANK RIGHT INTO SMITH STREET, PROCEED ALONG SMITH STREET, TURN RIGHT INTO VICTORIA STREET (R68), PROCEED ALONG VICTORIA STREET (R68), FOLLOW P33-2, PROCEED ALONG P33-2 TO WASBANK, PROCEED ALONG P33-2, TURN LEFT INTO STATION STREET, WASBANK TAXI RANK, OFFLOAD, LOAD, RETURN ALONG THE FORWARD ROUTE IN REVERSE.
- 12.19 FROM DUNDEE TAXI RANK TURN RIGHT INTO SMITH STREET, PROCEED ALONG SMITH STREET, TURN LEFT INTO VICTORIA STREET (R68), PROCEED WITH R68/33 BECOMING R33, PROCEED WITH R33(P34-3) TO VRYHEID TOWN STRAIGHT INTO CHURCH STREET, TURN RIGHT INTO VRYHEID TAXI RANK, OFFLOAD ONLY. FROM VRYHEID TAXI RANK TURN LEFT INTO CHURCH STREET, PROCEED ALONG CHURCH STREET STRAIGHT INTO STRETCH CRESCENT, TURN LEFT INTO RAILWAY STATION TAXI RANK, AND OFFLOAD ONLY. FROM RAILWAY STATION TAXI RANK TURN RIGHT INTO STRECH CRESCENT, PROCEED INTO CHURCH STREET, TURN RIGHT INTO VRYHEID TAXI RANK, LOAD ONLY AND RETURN ALONG CHURCH STREET, INTO R33 AND PROCEED ALONG THE REMAINDER OF THE FORWARD ROUTE IN REVERSE
- 12.20 FROM DUNDEE TAXI RANK TURN RIGHT INTO SMITH STREET, PROCEED ALONG SMITH STREET, PROCEED ALONG SMITH STREET, TURN RIGHT INTO VICTORIA STREET (R68), TURN LEFT INTO CORPORATION STREET, PROCEED STRAIGHT INTO DUNDEE HOSPITAL, OFFLOAD, LOAD AND RETURN ALONG FORWARD ROUTE IN REVERSE.
- 12.21 FROM DUNDEE TAXI RANK TURN RIGHT INTO SMITH STREET, PROCEED ALONG SMITH STREET, TURN RIGHT INTO VICTORIA STREET (R68), AND TURN RIGHT INTO STRATHMORE, OFFLOAD, LOAD AND RETURN ALONG FORWARD ROUTE IN REVERSE.
- 12.22 FROM DUNDEE TAXI RANK TURN RIGHT INTO SMITH STREET, PROCEED ALONG SMITH STREET, TURN RIGHT INTO VICTORIA STREET (R68), TURN RIGHT INTO HAJEE JAMAL STREET, PROCEED ALONG HAJEE JAMAL STREET, AND TURN RIGHT INTO PEACEVALE, OFFLOAD AND LOAD. PROCEED WITH HAJEE JAMAL STREET INTO FORESTDALE, OFFLOAD, LOAD. FROM FORESTDALE TURN RIGHT INTO COMMERCIAL STREET, PROCEED ALONG COMMERCIAL STREET STRAIGHT INTO WILSON STREET, PROCEED ALONG WILSON STREET, TURN RIGHT INTO VICTORIA STREET (R68), PROCEED ALONG VICTORIA STREET (R68), AND TURN LEFT INTO TAXI RANK.
- 12.23 9.5. PEACEVALE / FORESTDALE.

FROM DUNDEE TAXI RANK TURN RIGHT INTO SMITH STREET, PROCEED ALONG SMITH STREET, TURN LEFT INTO VICTORIA STREET (R68), TURN LEFT INTO BROWNING STREET, AND PROCEED ALONG BROWNING STREET STRAIGHT INTO MPATI ROAD, OFFLOAD, LOAD. FROM MPATI ROAD TURN RIGHT INTO UNION STREET, PROCEED ALONG UNION STREET, TURN LEFT INTO KARL LANDMAN STREET TO PICK N PAY CENTRE, OFFLOAD, LOAD. PROCEED ALONG KARL LANDMAN STREET, TURN LEFT INTO BEACONSFIELD STREET TO SPAR, OFFLOAD, LOAD.



LGKZNG26-2018-OCT

REGION: ALL

12.24 FROM DUNDEE TAXI RANK TURN RIGHT INTO SMITH STREET, PROCEED ALONG SMITH STREET, TURN RIGHT INTO VICTORIA STREET (R68), PROCEED ALONG VICTORIA STREET (R68), FOLLOW R68/R33, TURN RIGHT INTO R68, FOLLOW R68 TO NQUTHU, PROCEED ALONG R68 TO BABANANGO, FOLLOW R68 UP TO R34, TURN RIGHT INTO R34, FOLLOW R34 TO MELMOTH, FOLLOW R34 TO NKWALENI, TURN LEFT TOWARDS EMPANGENI (R34), PROCEED ALONG R34 TO EMPANGENI, STRAIGHT INTO MAIN ROAD, TURN RIGHT INTO WEIGHTMAN STREET TAXI RANK, OFFLOAD, LOAD AND RETURN ALONG THE FORWARD ROUTE IN REVERSE.

ALTERNATIVE

FROM DUNDEE TAXI RANK TURN RIGHT INTO SMITH STREET, PROCEED ALONG SMITH STREET, TURN LEFT INTO VICTORIA STREET (R68), PROCEED ALONG VICTORIA STREET (R68), FOLLOW R68/R33 TO VRYHEID, TURN RIGHT INTO VRYHEID BYPASS (R34) PROCEED ALONG R34 TOWARDS ULUNDI (R34), INTO R66, AND PROCEED TO ULUNDI TAXI RANK, OFFLOAD ONLY. FROM ULUNDI TAXI RANK RETURN TO R34, FOLLOW R34 TO MELMOTH, FOLLOW R34 TO NKWALENI, TURN LEFT TOWARDS EMPANGENI (R34), PROCEED ALONG R34 TO EMPANGENI STRAIGHT INTO MAIN ROAD, TURN RIGHT INTO WEIGHTMAN STREET TAXI RANK, OFFLOAD, LOAD AND RETURN ALONG THE FORWARD ROUTE IN REVERSE.

- 12.25 FROM DUNDEE TAXI RANK TURN RIGHT INTO SMITH, PROCEED ALONG SMITH STREET, TURN RIGHT INTO VICTORIA STREET (R68), PROCEED ALONG VICTORIA STREET, LEFT INTO WILSON STREET (R33), PROCEED ALONG WILSON STREET, FOLLOW R33 TO HELPMEKAAR, FOLLOW R33 TO POMEROY PROCEED ALONG PASS POMEROY FOLLOW R33 TO TUGELA FERRY TAXI RANK AND RETURN ALONG ROUTE IN REVERSE.
- 12.26 DUNDEE TO STRATHFORD FARM

FROM DUNDEE TAXI RANK TURN RIGHT INTO SMITH STREET, FROM SMITH STREET TURN LEFT INTO COMMERCIAL STREET FOLLOW R33 TO STRATHFORD FARM AND RETURN WITH PASSENGERS USING THE SAME ROUTE.



LGKZNG26-2018-OCT

| | Transport | | 001 |
|------|--|--|---|
| | Province of KwaZulu-Natal | | REGION: ALL |
| 1) | Application Number: APP0103970 | 2) | Gazette Number: LGKZNG26-2018-OCT |
| 3) | Applicant: MJ NTOMBELA ID NO. 4509025365087 Association: MONDLO & DISTRICT TAXI OWNERS ASSOCIATION | 4) | Applicant Address: PO BOX 689 EMONDLO KWAZULU-NATAL |
| | | | 3100 |
| 5) | Existing Licence Holder: NOT APPLICABLE ID NO. NOT APPLICABLE | 6) | Existing Licence Holder Address: NOT APPLICABLE |
| 7) | Type of application: NEW OPERATING LICENCE | 8) | Operating Licence Number: LGKZN0803000470 |
| 9) | Vehicle Type: MINIBUS | 10) | 1 X 15 (SEATED) + 0 (STANDING) |
| 11) | Region: ZULULAND | | |
| 12.1 | FROM MONDLO TAXI RANK TO POINT WITHIN THE SETTING DOWN OF PASSENGERS EN ROUTE. | E PROVI | NCE OF KZN ONLY. NO PICKING UP OR |
| 12.2 | MONDLO TO DUNDEE | | |
| | FROM MONDLO TAXI RANK, LEFT TO 3RD AVENU JOINING P411 ROAD, PASS POLICE STATION TO C LEFT TO R33 TO KINGSLEY, TAYSIDE, PROCEED OF THE SAME ROUTE WITH PASSENGERS. | GRACE, | RIGHT TURN TO P54 TO BLOOD RIVER, TURN |
| 12.3 | MONDLO TO DURBAN. | | |
| | STARTING POINT: MONDLO TAXI RANK, RIGHT TO JOINING P463, TURN RIGHT TO R34, PASS GLUCK NKWALINI TO ESHOWE, TO GINGINDLOVU, RIGHT STOP FOR REFRESHMENTS, START BACK TO N2, PASS UMHLANGA ROCKS, RIGHT TO ARGYLE, LE DURBAN STATION, PROCEED AND TURN RIGHT THILL STREET PINETOWN TAXI RANK, AND BACK TO | (STADT TO DOI , PASS S FT TO U TO BERE | TO MELMOTH, JOINING R68 TO NDUNDULU TO KODWENI TO N2, MANDINI TO ULTRA CITY STANGER, LEFT TO BALLITO, RIGHT TO M4, MNGENI ROAD, OFFLOAD PASSENGERS AT EA ROAD TO N3, RIGHT OLD MAIN ROAD TO |
| 12.4 | MONDLO TO NEWCASTLE | | |
| | MONDLO TAXI RANK, LEFT TO 3RD AVENUE, RIGH PROCEED TO P411, RIGHT TO P54, PASS BLOOD R37, PASS NINE MILE, LEFT TO N11, TURN TO ALL RIGHT TO NEWCASTLE TAXI RANK AND RETURN | RIVER S LEN STR | STORE, CROSS R33 TO R34, TURN LEFT TO REET AT THE LAST ROBOT, TURN LEFT AND |
| 12.5 | MONDLO TO NCOME PRISON | | |
| | FROM MONDLO TAXI RANK, PICK UP PASSENGER GOBINSIMBI STREET, PASS MONDLO POLICE STA LOAD AND LOAD PASSENGERS, BACK TO P54 TO PASSENGERS, RIGHT TO R34, JOIN CHURCH STR SHOPRITE TAXI RANK, OFF LOAD PASSENGERS A RANK, THE SAME ROUTE. | ATION TO BLOOD REET, LE | O P258, RIGHT P54, RIGHT TO D1311, OFF RIVER STORE, OFF LOAD AND LOAD FT TO LANDROS STREET, RIGHT TO |
| 12.6 | MVUZINI TO VRYHEID | | |
| | FROM MVUZINI TAXI RANK, TURN LEFT TO UNNAI MCHINSWAQNE CEMETRY, PROCEED TO 3RD AV MONDLO WARDS, LEFT TO R34, RIGHT TO CRESO PASS VRYHEID STATION, PROCEED TO CHURCH SHOPRITE TAXI RANK, BACK TO MVUZINI TAXI RA | ENUE TO CENT ST STREET | O P463, PICKING UP PASSENGERS ON ALL REET, PASS MPOFINI SECONDARY SCHOOL, F, RIGHT TO LANDROS STREET, RIGHT TO |
| 12.7 | 6. MONDLO TO NQUTU. | | |
| 1 | 1 | | |

STARTING POINT: MONDLO TAXI RANK, LEFT TO 3RD AVENUE TO GOBINSIMBI, PROCEED TO P258, PASS KWAMANYATHI BOTTLE STORE, PASS NTABABOMVU, TURN LEFT TO P54, PROCEED TO NQUTU, TURN LEFT TO TAXI RANK, RETURN BACK WITH PASSENGERS THE SAME ROUTE.



LGKZNG26-2018-OCT

REGION: ALL

1) **Application Number: APP0103971**

Applicant: M NALA 3) ID NO. 5702165357084

Association: DURBAN LONG DISTANCE TAXI

ASSOCIATION

5) **Existing Licence Holder: NOT APPLICABLE**

ID NO. NOT APPLICABLE

2) Gazette Number: LGKZNG26-2018-OCT

4) Applicant Address: 32 UMGENI ROAD **DURBAN KWA-ZULU NATAL**

4001

6) **Existing Licence Holder Address:**

NOT APPLICABLE

7) Type of application: NEW OPERATING LICENCE

9) Vehicle Type: MINIBUS TAXI

Operating Licence Number: 8)

LGKZN1303000605

10) 1 X 9-16 (SEATED) + 0 (STANDING)

11) Region: DURBAN CENTRAL

12.1 FROM APPROVED TAXI RANK IN DURBAN TO APPROVED TAXI RANK IN BABANANGO DIRECT AND RETURN.

FROM CARTWRIGHT FLATS TAXI RANK INTO UMGENI ROAD TURN INTO ARGYLE ROAD AND JOIN M4 PROCEED TO N2 AT BALLITO, INTO AND ALONG THE N2 TO R66, INTO AND ALONG R66, LEFT INTO AND ALONG R68 TO TAXI RANK AT BABANANGO AND RETURN.

RETURN TRIP

FROM BABANANGO TAXI RANK INTO AND ALONG R68, INTO AND ALONG R66, INTO N2, JOIN M4 AT BALLITO; PROCEED ALONG M4 TO DURBAN, RIGHT INTO ARGYLE ROAD, LEFT INTO UMGENI ROAD, RIGHT INTO LEOPOLD STREET, RIGHT INTO WARWICK AVENUE, RIGHT INTO ALICE STREET, LEFT INTO ALBERT STREET, TO CARTWRIGHT FLATS TAXI RANK.

12.2 FROM APPROVED TAXI RANKS IN DURBAN TO APPROVED TAXI RANKS IN MANGUZA DIRECT AND RETURN.

FROM CARTWRIGHT FLATS TAXI RANK INTO UMGENI ROAD TURN INTO ARGYLE ROAD AND JOIN M4 PROCEED TO N2 AT BALLITO, INTO AND ALONG N2, INTO AND ALONG R38, INTO AND ALONG R38 BY PASSING JOZINI INTO AND ALONG R22 TO KWANGWANASE. INTO MAIN ROAD KWANGWANASE TO KWANGWANSE TAXI RANK AND RETURN.

RETURN.

FROM KWANGWANASE TAXI RANK INTO MAIN ROAD, INTO AND ALONG R22, INTO AND ALONG R38 PASSING JOZINI, INTO AND ALONG N2, JOIN M4 AT BALLITO, PROCEED ALONG M4 TO DURBAN, RIGHT INTO ARGYLE STREET, LEFT INTO UMGENI ROAD, RIGHT INTO LEOPOLD STREET, RIGHT INTO WARWICK AVENUE, RIGHT INTO ALICE STREET, LEFT INTO ALBERT STREET, TO CARTWRIGHT FLATS TAXI RANK.

12.3 FROM APPROVED TAXI RANK IN DURBAN TO APPROVED TAXI RANK IN ESHOWE DIRECT AND RETURN.

FROM CRABBE STREET TAXI RANK, LEFT INTO OSBORNE STREET INTO FIRST AVENUE / STAMFORDHILL ROAD INTO ARGYLE ROAD JOIN M4 PROCEED TO N2 AT BALLITO, CONTINUE ALONG N2 TO R66, INTO AND ALONG R66, TO ESHOWE, INTO AND ALONG JOHN ROSS HIGHWAY, INTO OSBORNE ROAD TO ESHOWE TAXI RANK AND RETURN.

RETURN

FROM ESHOWE TAXI RANK INTO OSBORNE ROAD, INTO AND ALONG JOHN ROSS HIGHWAY, INTO AND ALONG R66, INTO AND ALONG N2, JOIN M4 AT BALLITO, PROCEED ALONG M4 TO DURBAN, RIGHT INTO ARGYLE ROAD, LEFT INTO UMGENI ROAD, RIGHT INTO LEOPOLD STREET, RIGHT INTO WARWICK AVENUE, RIGHT INTO ALICE STREET, LEFT INTO ALBERT STREET, UMGENI ROAD TO CRABBE STREET TAXI RANK.



LGKZNG26-2018-OCT

REGION: ALL

12.4 FROM APPROVED TAXI RANK IN DURBAN TO APPROVED TAXI RANK IN MKUZE DIRECT AND RETURN.

FROM CARTWRIGHT FLATS TAXI RANK INTO UMGENI ROAD TURN INTO ARGYLE ROAD AND JOIN M4 PROCEED TO N2 AT BALLITO, INTO AND ALONG N2 RIGHT INTO MKUZE MAIN ROAD, INTO EAGLE AVENUE TO MKUZE TAXI RANK AND RETURN.

RETURN

FROM MKUZE TAXI RANK INTO EAGLE AVENUE, INTO MAIN ROAD, INTO AND ALONG N2, JOIN M4 AT BALLITO, PROCEED ALONG M4 TO DURBAN, RIGHT INTO ARGYLE ROAD, LEFT INTO UMGENI ROAD, RIGHT INTO LEOPOLD STREET, RIGHT INTO WARWICK AVENUE, RIGHT INTO ALICE STREET, LEFT INTO ALBERT STREET TO CARTWRIGHT FLATS TAXI RANK.

12.5 APPROVED TAXI RANKS IN DURBAN TO APPROVED TAXI RANKS IN PONGOLA DIRECT AND RETURN.

FROM CARTWRIGHT FLATS TAXI RANK, INTO UMGENI ROAD, INTO ARGYLE ROAD JOIN M4 PROCEED TO N2 AT BALLITO, INTO AND ALONG N2 TO PONGOLA, TURNING INTO PONGOLA TAXI RANK AND RETURN.

RETURN

FROM PONGOLA TAXI RANK, INTO AND ALONG N2, JOIN M4 AT BALLITO, PROCEED ALONG M4 TO DURBAN, RIGHT INTO ARGYLE ROAD, LEFT INTO UMGENI ROAD, RIGHT INTO LEOPOLD STREET, RIGHT INTO WARWICK AVENUE, RIGHT INTO ALICE STREET LEFT INTO ALBERT STREET, INTO CARTWRIGHT FLATS TAXI RANK.

12.6 FROM CRABBE STREET TAXI RANK LEFT INTO OSBORNE STREET, INTO FIRST AVENUE / STAMFORDHILL ROAD INTO ARGYLE ROAD JOIN M4 PROCEED TO N2 AT BALLITO, INTO AND ALONG N2 TO R618 AT MTUBATUBA, INTO AND ALONG R618 TO TAXI RANK AT HLABISA AND RETURN.

FROM HLABISA TAXI RANK INTO AND ALONG R618, INTO AND ALONG N2, JOIN M4 AT BALLITO, PROCEED ALONG M4 TO DURBAN, RIGHT INTO ARGYLE ROAD, LEFT INTO UMGENI ROAD, RIGHT INTO LEOPOLD STREET, RIGHT INTO WARWICK AVENUE, RIGHT INTO ALICE STREET, LEFT INTO ALBERT STREET, UMGENI ROAD TO CRABBE STREET TAXI RANK.

12.7 FROM CRABBE STREET TAXI RANK, INTO OSBORNE STREET, INTO FIRST AVENUE / STAMFORDHILL ROAD INTO ARGYLE ROAD AND JOIN M4 PROCEED TO N2 AT BALLITO, INTO AND ALONG N2 TO R66, INTO AND ALONG R66 BY PASSING ESHOWE, INTO AND ALONG R34, RIGHT INTO AND ALONG R66 TO ULUNDI. INTO PRINCESS MAGOGO STREET TO ULUNDI TAXI RANK AND RETURN.

FROM ULUNDI TAXI RANK INTO PRINCESS MGOGO STREET, INTO AND ALONG R66, INTO AND ALONG R34, INTO AND ALONG R66 BY PASSING ESHOWE, INTO AND ALONG N2, JOIN M4 AT BALLITO, PROCEED ALONG M4 TO DURBAN, RIGHT INTO ARGYLE ROAD, LEFT INTO UMGENI ROAD, RIGHT INTO LEOPOLD STREET, RIGHT INTO WARWICK AVENUE, RIGHT INTO ALICE STREET, LEFT INTO ALBERT STREET, INTO UMGENI ROAD TO CRABBE STREET TAXI RANK.

12.8 FROM CARTWRIGHT FLATS TAXI RANK, INTO UMGENI ROAD TURN INTO ARGYLE ROAD AND JOIN M4 PROCEED TO N2 AT BALLITO, PROCEED ALONG N2 INTO AND ALONG R74 BY PASSING STANGER TO KRANSKOP, RIGHT INTO MAIN ROAD KRANSKOP TO KRANSKOP TAXI RANK AND RETURN.

FROM KRANSKOP TAXI RANK, INTO MAIN ROAD, INTO AND ALONG R74 BY PASSING STANGER, INTO AND ALONG N2, JOIN M4 AT BALLITO, PROCEED ALONG M4 TO DURBAN, RIGHT INTO ARGYLE ROAD, LEFT INTO UMGENI ROAD, RIGHT INTO LEOPOLD STREET, RIGHT INTO WARWICK AVENUE, RIGHT INTO ALICE STREET, LEFT INTO ALBERT STREET TO CARTWRIGHT FLATS TAXI RANK.

12.9 FROM CRABBE STREET TAXI RANK, INTO OSBORNE STREET, INTO FIRST AVENUE JOIN EPSOME ROAD, UMGENI ROAD INTO LEOPOLD STREET JOIN N3 AND PROCEED ALONG N3 TO R103 AT COLENSO, ALONG R103, JOIN N11 PROCEED TO R692 TO DUNDEE INTO AND ALONG R68, INTO DUNDEE AND TURN TO VICTORIA STREET TAXI RANK IN DUNDEE AND RETURN.

FROM VICTORIA STREET TAXI RANK INTO AND ALONG R68, INTO AND ALONG R692, INTO AND ALONG N11, INTO AND ALONG R103, JOIN N3 AT COLENSO, INTO AND ALONG N3 TO DURBAN, OLD DUTCH ROAD, ALICE STREET, LEFT INTO ALBERT STREET, UMGENI ROAD TO CRABBE STREET TAXI RANK.



LGKZNG26-2018-OCT

REGION: ALL

12.10 FROM CRABBE STREET TAXI RANK, INTO OSBORNE STREET, INTO FIRST AVENUE / STAMFORDHILL ROAD INTO ARGYLE ROAD JOIN M4 PROCEED TO N2 AT BALLITO, INTO AND ALONG N2 TO R34, INTO AND ALONG R34 (JOHN ROSS HIGHWAY), INTO AND ALONG BULLION ROAD, INTO KRUGER RAND ROAD TO RICHARDSBAY TAXI RANK AND RETURN.

FROM RICHARDSBAY TAXI RANK, INTO KRUGER RAND ROAD, INTO AND ALONG BULLION ROAD, ALONG R34 (JOHN ROSS HIGHWAY), INTO AND ALONG N2, JOIN M4 AT BALLITO, PROCEED ALONG M4 TO DURBAN, RIGHT INTO ARGYLE ROAD, LEFT INTO UMGENI ROAD, RIGHT INTO LEOPOLD STREET, RIGHT INTO WARWICK AVENUE, RIGHT INTO ALICE STREET, LEFT INTO ALBERT STREET, INTO UMGENI ROAD INTO CRABBE STREET TAXI RANK.

12.11 FROM CRABBE STREET TAXI RANK, INTO OSBORNE STREET, INTO FIRST AVENUE / STAMFORDHILL ROAD INTO ARGYLE ROAD JOIN M4 PROCEED TO N2 AT BALLITO, INTO AND ALONG N2 TO R22 AT HLUHLUWE INTO MAIN ROAD HLULUWE, INTO HLULUWE TAXI RANK AND RETURN.

RETURN

FROM HLULUWE TAXI RANK, INTO MAIN ROAD, INTO AND ALONG R22, INTO AND ALONG N2, JOIN M4 AT BALLITO; PROCEED ALONG M4 TO DURBAN, RIGHT INTO ARGYLE ROAD, LEFT INTO UMGENI ROAD, RIGHT INTO LEOPOLD STREET, RIGHT INTO WARWICK AVENUE, RIGHT INTO ALICE STREET, LEFT INTO ALBERT STREET, INTO UMGENI ROAD TO CRABBE STREET TAXI RANK

12.12 FROM CRABBE STREET TAXI RANK, INTO OSBORNE STREET, INTO FIRST AVENUE INTO EPSOME ROAD AND TURN INTO LEOPOLD STREET, INTO AND ALONG N3 AND PROCEED TO R103 AT COLENSO INTO AND ALONG R103, INTO AND ALONG N11 TO NEWCASTLE, TURN INTO ALLEN STREET, INTO KIRKLAND STREET, VOORTREKKER STREET TO NEWCASTLE TAXI RANK AND RETURN.

RETURN

FROM NEWCASTLE TAXI RANK INTO VOORTREKKER STREET, INTO KIRKLAND STREET, INTO ALLEN STREET, INTO AND ALONG N11, INTO AND ALONG R103, JOIN N3 AT COLENSO, INTO AND ALONG N3 TO DURBAN, INTO OLD DUTCH ROAD, ALICE STREET

12.13 FROM CRABBE STREET TAXI RANK, INTO OSBORNE STREET INTO FIRST AVENUE, JOIN EPSOME ROAD, UMGENI ROAD INTO LEOPOLD STREET, JOIN N3 AND PROCEED ALONG N3, FROM N3 ONTO R103 AT COLENSO JOIN N11 INTO LADYSMITH AND TURN AT QUEEN STREET TO LADYSMITH TAXI RANK AND RETURN.

RETURN

FROM LADYSMITH TAXI RANK INTO QUEEN STREET, INTO N11, INTO AND ALONG R103, JOIN N3 AT COLENSO, INTO AND ALONG N3 TO DURBAN, INTO OLD DUTCH ROAD, ALICE STREET, LEFT INTO ALBERT STREET, UMGENI ROAD TO CRABBE STREET TAXI RANK.



LGKZNG26-2018-OCT

REGION: ALL

12.14 FROM APPROVED TAXI RANK IN DURBAN TO APPROVED TAXI RANKS IN EMPANGENI DIRECT AND

FROM CRABBE STREET TAXI RANK, INTO OSBORNE STREET, INTO FIRST AVENUE / STAMFORDHILL ROAD INTO ARGYLE ROAD JOIN M4 PROCEED TO N2 AT BALLITO, INTO AND ALONG N2 TO R66, INTO AND ALONG R66 BY PASSING GINGINDLOVU, INTO ALONG R102 TO EMPANGENI, LEFT INTO AND ALONG JOHN ROSS HIGHWAY TO EMPANGENI "A" TAXI RANK AND RETURN.

RETURN

FROM EMPANGENI "A" TAXI RANK INTO AND ALONG JOHN ROSS HIGHWAY, RIGHT INTO R102, INTO AND ALONG R66 BY PASSING GINGINDLOVU, INTO AND ALONG N2, JOIN M4 AT BALLITO, PROCEED ALONG M4 TO DURBAN, RIGHT INTO ARGYLE ROAD, LEFT INTO UMGENI ROAD, RIGHT INTO LEOPOLD STREET, RIGHT INTO WARWICK AVENUE, RIGHT INTO ALICE STREET, LEFT INTO ALBERT STREET, INTO UMGENI ROAD TO CRABBE STREET TAXI RANK.

FROM CRABBE STREET TAXI RANK, INTO OSBORNE STREET, INTO FIRST AVENUE / STAMFORDHILL ROAD INTO ARGYLE ROAD JOIN M4 PROCEED TO N2 AT BALLITO, INTO AND ALONG N2 TO R66, INTO AND ALONG R66 BY PASSING GINGINDLOVU INTO AND ALONG R102, INTO AND ALONG TANNER ROAD (EMPANGENI RAIL), TO "B" RANK EMPANGENI RAIL AND RETURN.

RETURN

FROM "B" RANK EMPANGENI RAIL INTO AND ALONG TANNER ROAD, INTO AND ALONG R102, INTO AND ALONG R66 BY PASSING GINGINDLOVU, INTO N2, JOIN M4 AT BALLITO, PROCEED ALONG M4 TO DURBAN, RIGHT INTO ARGYLE ROAD, INTO UMGENI ROAD, RIGHT INTO LEOPOLD STREET, RIGHT INTO WARWICK AVENUE, RIGHT INTO ALICE STREET, LEFT INTO ALBERT STREET, INTO UMGENI ROAD TO CRABBE STREET TAXI RANK.

12.15 FROM APPROVED TAXI RANKS IN DURBAN TO APPROVED TAXI RANK IN MELMOTH DIRECT AND RETURN.

FROM CRABBE STREET TAXI RANK, LEFT INTO OSBORNE, INTO FIRST AVENUE / STAMFORDHILL ROAD INTO ARGYLE ROAD JOIN M4 PROCEED TO N2 AT BALLITO, INTO AND ALONG N2 TO R66, INTO AND ALONG R66 TO MELMOTH, INTO AND VICTORIA STREET TO MELMOTH TAXI RANK AND RETURN.

RETURN

FROM MELMOTH TAXI RANK INTO VICTORIA STREET, INTO AND ALONG R66, INTO AND ALONG N2, JOIN M4 AT BALLITO; PROCEED ALONG M4 TO DURBAN, RIGHT INTO ARGYLE ROAD, LEFT INTO UMGENI ROAD, RIGHT INTO LEOPOLD STREET, RIGHT IN TO WARWICK AVENUE, RIGHT INTO ALICE STREET, LEFT INTO ALBERT STREET, INTO UMGENI ROAD TO CRABBE STREET TAXI RANK.

12.16 FROM APPROVED TAXI RANK IN DURBAN TO APPROVED TAXI RANK IN MANDINI DIRECT AND RETURN FORWARD TRIP.

ROUTE: FROM CARTWRIGHT FLATS TAXI RANK INTO UMGENI ROAD TURN INTO ARGYLE ROAD AND JOIN M4 PROCEED TO N2 AT BALLITO, INTO AND ALONG N2 UNTIL R245, INTO AND ALONG R245 VIA DARNALL TO R102, INTO AND ALONG R102 TO R258 INTO MANDINI, INTO AND ALONG MAIN ROAD MANDINI TO AMATIKULU RANKING AT THE MANDINI TAXI RANK AND RETURN.

RETURN TRIP.

ROUTE: FROM MANDINI TAXI RANK INTO AND ALONG MAIN ROAD FROM AMATIKULU, INTO R258, INTO AND ALONG R102 VIA DARNALL INTO AND ALONG R245, INTO N2, JOIN M4 AT BALLITO, PROCEED ALONG M4 TO DURBAN, RIGHT INTO ARGYLE ROAD, LEFT INTO UMGENI ROAD, RIGHT INTO LEOPOLD STREET, RIGHT INTO WARWICK AVENUE, RIGHT INTO ALICE STREET, LEFT INTO ALBERT STREET TO CARTWRIGHT FLATS TAXI RANK.



LGKZNG26-2018-OCT

REGION: ALL

12.17 FROM APPROVED TAXI RANK IN DURBAN TO APPROVED TAXI RANK IN MTUBATUBA DIRECT AND RETURN FORWARD TRIP.

ROUTE: FROM CRABBE STREET TAXI RANK, LEFT INTO OSBORNE STREET INTO FIRST AVENUE / STAMFORDHILL ROAD INTO ARGYLE ROAD JOIN M4 PROCEED TO N2 AT BALLITO, INTO AND ALONG N2 TO BHOBOZA ROAD (MTUBATUBA) INTO AND ALONG BHOBOZA ROAD, INTO AND ALONG RIVERVIEW ROAD, INTO AND ALONG JOHN ROSS ROAD, INTO AND ALONG NYATHI ROAD TO MTUBATUBA TAXI RANK AND RETURN.

RETURN TRIP.

ROUTE: FROM MTUBATUBA TAXI RANK, INTO AND ALONG NYATHI ROAD, INTO AND ALONG JOHN ROSS ROAD, INTO AND ALONG RIVERVIEW ROAD, INTO AND ALONG BHOBOZA ROAD, INTO AND ALONG N2, JOIN M4 AT BALLITO, PROCEED ALONG M4 TO DURBAN, RIGHT INTO ARGYLE ROAD, LEFT INTO UMGENI ROAD, RIGHT INTO LEOPOLD STREET, RIGHT INTO WARWICK AVENUE, RIGHT INTO ALICE STREET, LEFT INTO ALBERT STREET, UMGENI ROAD TO CRABBE STREET TAXI RANK

12.18 FROM APPROVED TAXI RANK IN DURBAN TO APPROVED TAXI RANK IN STANGER DIRECT AND RETURN FORWARD TRIP.

ROUTE: FROM CARTWRIGHT FLATS TAXI RANK INTO UMGENI ROAD TURN INTO ARGYLE ROAD AND JOIN M4, INTO AND ALONG M4, INTO R214 VIA UMHLALI, JOIN R102 VIA SHAKASKRAAL TURN INTO CHIEF ALBERT LUTHULI STREET INTO BALCOMBE ROAD TO KWA DUKUZA/STANGER TAXI RANK AND RETURN.

RETURN TRIP.

ROUTE: FROM KWADUKUZA / STANGER TAXI RANK INTO BALCOMBE ROAD, INTO CHIEF ALBERT LUTHULI STREET, JOIN THE R102 VIA SHAKASKRAAL, INTO R214 VIA UMHLALI , INTO AND ALONG M4 TO DURBAN, INTO ARGYLE ROAD, LEFT INTO UMGENI ROAD, RIGHT INTO LEOPOLD STREET, RIGHT INTO WARWICK AVENUE, RIGHT INTO ALICE STREET LEFT INTO ALBERT STREET, INTO CARTWRIGHT FLATS TAXI RANK.

12.19 FROM APPROVED TAXI RANK IN DURBAN TO APPROVED TAXI RANK IN NONGOMA.

FORWARD TRIP.

ROUTE: FROM CRABBE STREET TAXI RANK LEFT INTO OSBORNE STREET, INTO FIRST AVENUE / STAMFORDHILL ROAD INTO ARGYLE ROAD AND JOIN M4 PROCEED TO N2 AT BALLITO, INTO AND ALONG N2 TO R66, INTO AND ALONG R66 BY PASSING ESHOWE, INTO AND ALONG R34, TURN TO R66 TO NONGOMA BY PASSING ULUNDI TO NONGOMA TAXI RANK AND RETURN.

RETURN TRIP.

ROUTE: FROM NONGOMA TAXI RANK, TURN INTO R66 BY PASSING ULUNDI, INTO AND ALONG R34, INTO AND ALONG R66 BY PASSING ESHOWE, INTO AND ALONG N2, JOIN M4 AT BALLITO, PROCEED ALONG M4 TO DURBAN, RIGHT INTO ARGYLE ROAD, LEFT INTO UMGENI ROAD, RIGHT INTO LEOPOLD STREET, RIGHT INTO WARWICK AVENUE, RIGHT INTO ALICE STREET, LEFT INTO ALBERT STREET, UMGENI ROAD, TO CRABBE STREET TAXI RANK.



LGKZNG26-2018-OCT

REGION: ALL

12.20 FROM APPROVED TAXI RANK IN DURBAN TO APPROVED TAXI RANK IN VRYHEID DIRECT AND RETURN FORWARD TRIP.

ROUTE: FROM CRABBE STREET TAXI RANK LEFT INTO OSBORNE STREET, INTO FIRST AVENUE, STAMFORDHILL ROAD JOIN M4 PROCEED TO N2 AT BALLITO INTO AND ALONG N2, TO R66 VIA GINGINDLOVU INTO AND ALONG R34 VIA MELMOTH AND CONTINUE TO VRYHEID EAST ON R34 JOIN STRETCH STREET AND TURN AT BOCRET STREET TO VRYHEID TAXI RANK AND RETURN.

RETURN TRIP.

ROUTE: FROM VRYHEID TAXI RANK INTO BOCRET STREET, INTO STRETCH STREET, INTO R34 WEST, INTO AND ALONG R34 VIA MELMOTH, INTO AND ALONG R66 VIA GINGINDLOVU, INTO AND ALONG N2, JOIN M4 AT BALLITO, PROCEED ALONG M4 TO DURBAN, RIGHT INTO ARGYLE ROAD, LEFT INTO UMGENI ROAD, RIGHT INTO LEOPOLD STREET, RIGHT INTO WARWICK AVENUE, RIGHT INTO ALICE STREET, LEFT INTO ALBERT STREET, UMGENI ROAD TO CRABBE STREET TAXI RANK.

NB: RETURN JOURNEY

THE RETURN TRIP IS THE FORWARD TRIP IN REVERSE SAVE AND EXCEPT WHERE ONE WAY STREETS IN CITY AREAS DO NOT ALLOW THIS WHEREUPON THE ROUTE SHALL BE AS CLOSE AS POSSIBLE TO THAT OF THE FORWARD TRIP AND AS PRESCRIBED BY THE RELEVANT LOCAL AUTHORITY.



LGKZNG26-2018-OCT

REGION: ALL

1) **Application Number: APP0103973**

Applicant: G MBEJE 3) ID NO. 5009110390081

Association: SWAYIMANA TAXI ASSOCIATION

5) Existing Licence Holder: NOT APPLICABLE

ID NO. NOT APPLICABLE

Type of application: NEW OPERATING LICENCE 7)

Vehicle Type: MINIBUS 11) Region: UMGUNGUNDLOVU

9)

12.1

2) Gazette Number: LGKZNG26-2018-OCT

4) Applicant Address: P O BOX 371 **WARTBURG** KWAZULU NATAL 3233

6) **Existing Licence Holder Address: NOT APPLICABLE**

8) **Operating Licence Number: NOTAVAILABLE**

1 X 15 (SEATED) + 0 (STANDING)

SWAYIMANE TO DURBAN VIA HAMMERSDALE AND PINETOWN.

OUTBOUND FROM: APPROVED TAXI RANK AT SWAYIMANE, LEFT INTO P423 LEFT INTO NAGEL DAM RD (MR1-3), RIGHT INTO R 103 INTO KELLY RD TO APPROVED TAXI RANK AT HAMMERSDALE DROP OFF PASSENGERS. NO PICKING UP AT HAMMERSDALE. RETURN TO R 103 RIGHT ONTO N3, LEFT AT M13 TAKE PINETOWN / WESTMEAD OFF RAMP, LEFT INTO OLD MAIN RD, RIGHT INTO MOODIE ST, RIGHT INTO HILL ST. LEFT INTO LINK RD TO APPROVED TAXI RANK AT PINETOWN. DROP OFF ONLY NO PICKING UP AT PINETOWN. INTO CHAPEL ST, RIGHT INTO CROMPTON ST, LEFT INTO M13, INTO N3, LEFT INTO M4. RIGHT INTO MARKET RD. RIGHT INTO UNIVERSITY AVE. RIGHT INTO LANCERS RD TO APPROVED RANK IN DURBAN, LANCERS RD RANK.

10)

INBOUND FROM: LANCERS RD RANK DURBAN, LEFT INTO WARWICK AVE, LEFT ONTO N3 NORTHBOUND, TAKE CATO RIDGE OFF RAMP, RIGHT INTO R 103, LEFT INTO NAGEL DAM RD, RIGHT INTO P423 TO APPROVED TAXI RANK IN SWAYIMANE. DROP OFF ON ROADS D1017, D457, D 1019 AND D1013 IN SWAYIMANE PERMITTED.

ALTERNATIVE INBOUND ROUTE:

FROM LANCERS RD RANK DURBAN, LEFT INTO WARWICK AVE INTO N3 NORTHBOUND, TAKE OFF RAMP AT GREYTOWN RD PIETERMARITZBURG INTO R33 RIGHT INTO R614 RIGHT INTO WINDYHILL RD LEFT INTO D599 TO APPROVED TAXI RANK AT SWAYIMANE.

12.2 WARTBURG TO GREYTOWN.

> OUTBOUND FROM: APPROVED TAXI RANK IN WARTBURG INTO MILL RD, RIGHT INTO R614, RIGHT INTO NOODSBURG RD, LEFT INTO KHAMANZI RD, RIGHT INTO R33, RIGHT ONTO SERGEANT ST, TO APPROVED TAXI RANK IN GREYTOWN.

> INBOUND FROM: APPROVED TAXI RANK IN GREYTOWN, INTO SERGEANT ST INTO R 33 INTO KHAMANZI RD, INTO NOODSBURG RD, INTO D681, INTO R614, INTO MILL RD TO APPROVED TAXI RANK IN WARTBURG.

12.3 WARTBURG TO DALTON.

> FROM APPROVED TAXI RANK IN WARTBURG INTO MILL RD, RIGHT INTO R 614, LEFT INTO D681 INTO NOODSBURG RD LEFT INTO DALTON TO APPROVED TAXI RANK AT DALTON.

INBOUND ROUTE.

FROM APPROVED TAXI RANK AT DALTON, INTO NOODSBURG RD INTO D681INTO R614 INTO MILL RD TO APPROVED TAXI RANK AT WARTBURG.

12.4 WARTBURG TO NEW HANOVER

> OUTBOUND ROUTE: FROM APPROVED TAXI RANK AT WARTBURG INTO MILL RD, LEFT INTO R 614, RIGHT INTO SCHROEDER'S RD, LEFT INTO R 33 LEFT TO APPROVED TAXI RANK AT NEW HANOVER.

> INBOUND ROUTE: FROM APPROVED TAXI RANK AT NEW HANOVER INTO R 33 INTO SCHROEDER RD INTO R 614. INTO MILL RD TO APPROVED TAXI RANK AT WARTBURG.



LGKZNG26-2018-OCT

REGION: ALL

WARTBURG TO PIETERMARITZBURG OUTBOUND ROUTE: FROM APPROVED TAXI RANK AT WARTBURG INTO MILL RD, LEFT INTO R614, LEFT INTO R33 INTO OLD GREYTOWN RD, INTO CHURCH ST, LEFT INTO MARKET ST RANK DROP OFF AT MARKET RANK, LEFT INTO LONG MARKET ST, LEFT INTO RETIEF ST, RIGHT INTO BERG ST TO CHURCH ST RANK NO 5 BELOW EAST ST. INBOUND ROUTE: FROM CHURCH ST RANK NO 5 INTO EAST ST, INTO CHURCH ST, INTO GREYTOWN RD, INTO R33 RIGHT INTO R614 TO APPROVED TAXI RANK AT WARTBURG.

12.6 SWAYIMANE TO PIETERMARITZBURG.

OUTBOUND ROUTE: FROM APPROVED TAXI RANK AT SWAYIMANE INTO P423, LEFT INTO R614, LEFT INTO R33 INTO GREYTOWN RD, INTO CHURCH STREET, TURN RIGHT INTO RETIEF ST, RIGHT INTO BERG ST TO CHURCH ST RANK NO.5.

INBOUND ROUTE: FROM CHURCH ST RANK NO 5 INTO EAST ST, INTO CHURCH ST, INTO GREYTOWN RD, INTO R33 RIGHT INTO R614 INTO P423 TO APPROVED TAXI RANK AT SWAYIMANE.



LGKZNG26-2018-OCT

REGION: ALL

1) Application Number: APP0103974

3) Applicant: TI GABELA ID NO. 7701275394084

Association: SWAYIMANA TAXI ASSOCIATION

2)

4)

8)

10)

PO BOX 369 WARTBURG KWA ZULU NATAL

Applicant Address:

3200

5) Existing Licence Holder: NOT APPLICABLE

ID NO. NOT APPLICABLE

6) Existing Licence Holder Address:

Gazette Number: LGKZNG26-2018-OCT

Operating Licence Number: NOTAVAILABLE

NOT APPLICABLE

7) Type of application: NEW OPERATING LICENCE

1 X 15 (SEATED) + 0 (STANDING)

9) Vehicle Type: MINIBUS

11) Region: UMGUNGUNDLOVU

12.1 SWAYIMANE TO DURBAN VIA HAMMERSDALE AND PINETOWN.

OUTBOUND FROM: APPROVED TAXI RANK AT SWAYIMANE, LEFT INTO P423 LEFT INTO NAGEL DAM RD (MR1-3), RIGHT INTO R 103 INTO KELLY RD TO APPROVED TAXI RANK AT HAMMERSDALE DROP OFF PASSENGERS. NO PICKING UP AT HAMMERSDALE. RETURN TO R 103 RIGHT ONTO N3, LEFT AT M13 TAKE PINETOWN / WESTMEAD OFF RAMP, LEFT INTO OLD MAIN RD, RIGHT INTO MOODIE ST, RIGHT INTO HILL ST, LEFT INTO LINK RD TO APPROVED TAXI RANK AT PINETOWN. DROP OFF ONLY NO PICKING UP AT PINETOWN. INTO CHAPEL ST, RIGHT INTO CROMPTON ST, LEFT INTO M13, INTO N3, LEFT INTO M4, RIGHT INTO MARKET RD, RIGHT INTO UNIVERSITY AVE, RIGHT INTO LANCERS RD TO APPROVED RANK IN DURBAN, LANCERS RD RANK.

INBOUND FROM: LANCERS RD RANK DURBAN, LEFT INTO WARWICK AVE, LEFT ONTO N3 NORTHBOUND, TAKE CATO RIDGE OFF RAMP, RIGHT INTO R 103, LEFT INTO NAGEL DAM RD, RIGHT INTO P423 TO APPROVED TAXI RANK IN SWAYIMANE. DROP OFF ON ROADS D1017, D457, D 1019 AND D1013 IN SWAYIMANE PERMITTED.

ALTERNATIVE INBOUND ROUTE:

FROM LANCERS RD RANK DURBAN, LEFT INTO WARWICK AVE INTO N3 NORTHBOUND, TAKE OFF RAMP AT GREYTOWN RD PIETERMARITZBURG INTO R33 RIGHT INTO R614 RIGHT INTO WINDYHILL RD LEFT INTO D599 TO APPROVED TAXI RANK AT SWAYIMANE.

12.2 WARTBURG TO GREYTOWN.

OUTBOUND FROM: APPROVED TAXI RANK IN WARTBURG INTO MILL RD, RIGHT INTO R614, RIGHT INTO NOODSBURG RD, LEFT INTO KHAMANZI RD, RIGHT INTO R33, RIGHT ONTO SERGEANT ST, TO APPROVED TAXI RANK IN GREYTOWN.

INBOUND FROM: APPROVED TAXI RANK IN GREYTOWN, INTO SERGEANT ST INTO R 33 INTO KHAMANZI RD, INTO NOODSBURG RD, INTO D681, INTO R614, INTO MILL RD TO APPROVED TAXI RANK IN WARTBURG.

12.3 WARTBURG TO DALTON.

FROM APPROVED TAXI RANK IN WARTBURG INTO MILL RD, RIGHT INTO R 614, LEFT INTO D681 INTO NOODSBURG RD LEFT INTO DALTON TO APPROVED TAXI RANK AT DALTON.

INBOUND ROUTE.

FROM APPROVED TAXI RANK AT DALTON, INTO NOODSBURG RD INTO D681INTO R614 INTO MILL RD TO APPROVED TAXI RANK AT WARTBURG.

12.4 WARTBURG TO NEW HANOVER

OUTBOUND ROUTE: FROM APPROVED TAXI RANK AT WARTBURG INTO MILL RD, LEFT INTO R 614, RIGHT INTO SCHROEDER'S RD, LEFT INTO R 33 LEFT TO APPROVED TAXI RANK AT NEW HANOVER.

INBOUND ROUTE: FROM APPROVED TAXI RANK AT NEW HANOVER INTO R 33 INTO SCHROEDER RD INTO R 614. INTO MILL RD TO APPROVED TAXI RANK AT WARTBURG.



LGKZNG26-2018-OCT

REGION: ALL

WARTBURG TO PIETERMARITZBURG OUTBOUND ROUTE: FROM APPROVED TAXI RANK AT WARTBURG INTO MILL RD, LEFT INTO R614, LEFT INTO R33 INTO OLD GREYTOWN RD, INTO CHURCH ST, LEFT INTO MARKET ST RANK DROP OFF AT MARKET RANK, LEFT INTO LONG MARKET ST, LEFT INTO RETIEF ST, RIGHT INTO BERG ST TO CHURCH ST RANK NO 5 BELOW EAST ST. INBOUND ROUTE: FROM CHURCH ST RANK NO 5 INTO EAST ST, INTO CHURCH ST, INTO GREYTOWN RD, INTO R33 RIGHT INTO R614 TO APPROVED TAXI RANK AT WARTBURG.

12.6 SWAYIMANE TO PIETERMARITZBURG.

OUTBOUND ROUTE: FROM APPROVED TAXI RANK AT SWAYIMANE INTO P423, LEFT INTO R614, LEFT INTO R33 INTO GREYTOWN RD, INTO CHURCH STREET, TURN RIGHT INTO RETIEF ST, RIGHT INTO BERG ST TO CHURCH ST RANK NO.5.

INBOUND ROUTE: FROM CHURCH ST RANK NO 5 INTO EAST ST, INTO CHURCH ST, INTO GREYTOWN RD, INTO R33 RIGHT INTO R614 INTO P423 TO APPROVED TAXI RANK AT SWAYIMANE.



LGKZNG26-2018-OCT

REGION: ALL

1) Application Number: APP0103975

3) Applicant: TI GABELA ID NO. 7701275394084

Association: SWAYIMANA TAXI ASSOCIATION

4) Applicant Address:

PO BOX 369 WARTBURG KWA ZULU NATAL

3200

2)

8)

10)

5) Existing Licence Holder: NOT APPLICABLE

ID NO. NOT APPLICABLE

6) Existing Licence Holder Address:

Gazette Number: LGKZNG26-2018-OCT

Operating Licence Number: NOTAVAILABLE

NOT APPLICABLE

7) Type of application: NEW OPERATING LICENCE

1 X 15 (SEATED) + 0 (STANDING)

9) Vehicle Type: MINIBUS

11) Region: UMGUNGUNDLOVU

12.1 SWAYIMANE TO DURBAN VIA HAMMERSDALE AND PINETOWN.

OUTBOUND FROM: APPROVED TAXI RANK AT SWAYIMANE, LEFT INTO P423 LEFT INTO NAGEL DAM RD (MR1-3), RIGHT INTO R 103 INTO KELLY RD TO APPROVED TAXI RANK AT HAMMERSDALE DROP OFF PASSENGERS. NO PICKING UP AT HAMMERSDALE. RETURN TO R 103 RIGHT ONTO N3, LEFT AT M13 TAKE PINETOWN / WESTMEAD OFF RAMP, LEFT INTO OLD MAIN RD, RIGHT INTO MOODIE ST, RIGHT INTO HILL ST, LEFT INTO LINK RD TO APPROVED TAXI RANK AT PINETOWN. DROP OFF ONLY NO PICKING UP AT PINETOWN. INTO CHAPEL ST, RIGHT INTO CROMPTON ST, LEFT INTO M13, INTO N3, LEFT INTO M4, RIGHT INTO MARKET RD, RIGHT INTO UNIVERSITY AVE, RIGHT INTO LANCERS RD TO APPROVED RANK IN DURBAN, LANCERS RD RANK.

INBOUND FROM: LANCERS RD RANK DURBAN, LEFT INTO WARWICK AVE, LEFT ONTO N3 NORTHBOUND, TAKE CATO RIDGE OFF RAMP, RIGHT INTO R 103, LEFT INTO NAGEL DAM RD, RIGHT INTO P423 TO APPROVED TAXI RANK IN SWAYIMANE. DROP OFF ON ROADS D1017, D457, D 1019 AND D1013 IN SWAYIMANE PERMITTED.

ALTERNATIVE INBOUND ROUTE:

FROM LANCERS RD RANK DURBAN, LEFT INTO WARWICK AVE INTO N3 NORTHBOUND, TAKE OFF RAMP AT GREYTOWN RD PIETERMARITZBURG INTO R33 RIGHT INTO R614 RIGHT INTO WINDYHILL RD LEFT INTO D599 TO APPROVED TAXI RANK AT SWAYIMANE.

12.2 WARTBURG TO GREYTOWN.

OUTBOUND FROM: APPROVED TAXI RANK IN WARTBURG INTO MILL RD, RIGHT INTO R614, RIGHT INTO NOODSBURG RD, LEFT INTO KHAMANZI RD, RIGHT INTO R33, RIGHT ONTO SERGEANT ST, TO APPROVED TAXI RANK IN GREYTOWN.

INBOUND FROM: APPROVED TAXI RANK IN GREYTOWN, INTO SERGEANT ST INTO R 33 INTO KHAMANZI RD, INTO NOODSBURG RD, INTO D681, INTO R614, INTO MILL RD TO APPROVED TAXI RANK IN WARTBURG.

12.3 WARTBURG TO DALTON.

FROM APPROVED TAXI RANK IN WARTBURG INTO MILL RD, RIGHT INTO R 614, LEFT INTO D681 INTO NOODSBURG RD LEFT INTO DALTON TO APPROVED TAXI RANK AT DALTON.

INBOUND ROUTE.

FROM APPROVED TAXI RANK AT DALTON, INTO NOODSBURG RD INTO D681INTO R614 INTO MILL RD TO APPROVED TAXI RANK AT WARTBURG.

12.4 WARTBURG TO NEW HANOVER

OUTBOUND ROUTE: FROM APPROVED TAXI RANK AT WARTBURG INTO MILL RD, LEFT INTO R 614, RIGHT INTO SCHROEDER'S RD, LEFT INTO R 33 LEFT TO APPROVED TAXI RANK AT NEW HANOVER.

INBOUND ROUTE: FROM APPROVED TAXI RANK AT NEW HANOVER INTO R 33 INTO SCHROEDER RD INTO R 614, INTO MILL RD TO APPROVED TAXI RANK AT WARTBURG.



LGKZNG26-2018-OCT

REGION: ALL

WARTBURG TO PIETERMARITZBURG OUTBOUND ROUTE: FROM APPROVED TAXI RANK AT WARTBURG INTO MILL RD, LEFT INTO R614, LEFT INTO R33 INTO OLD GREYTOWN RD, INTO CHURCH ST, LEFT INTO MARKET ST RANK DROP OFF AT MARKET RANK, LEFT INTO LONG MARKET ST, LEFT INTO RETIEF ST, RIGHT INTO BERG ST TO CHURCH ST RANK NO 5 BELOW EAST ST. INBOUND ROUTE: FROM CHURCH ST RANK NO 5 INTO EAST ST, INTO CHURCH ST, INTO GREYTOWN RD, INTO R33 RIGHT INTO R614 TO APPROVED TAXI RANK AT WARTBURG.

12.6 SWAYIMANE TO PIETERMARITZBURG.

OUTBOUND ROUTE: FROM APPROVED TAXI RANK AT SWAYIMANE INTO P423, LEFT INTO R614, LEFT INTO R33 INTO GREYTOWN RD, INTO CHURCH STREET, TURN RIGHT INTO RETIEF ST, RIGHT INTO BERG ST TO CHURCH ST RANK NO.5.

INBOUND ROUTE: FROM CHURCH ST RANK NO 5 INTO EAST ST, INTO CHURCH ST, INTO GREYTOWN RD, INTO R33 RIGHT INTO R614 INTO P423 TO APPROVED TAXI RANK AT SWAYIMANE.



LGKZNG26-2018-OCT

REGION: ALL

1) Application Number: APP0103976

3) Applicant: TI GABELA ID NO. 7701275394084

Association: SWAYIMANA TAXI ASSOCIATION

4) Applicant Address:

3200

PO BOX 369
WARTBURG
KWA ZULU NATAL

2)

8)

5) Existing Licence Holder: NOT APPLICABLE

ID NO. NOT APPLICABLE

6) Existing Licence Holder Address:

Gazette Number: LGKZNG26-2018-OCT

Operating Licence Number: NOTAVAILABLE

NOT APPLICABLE

7) Type of application: NEW OPERATING LICENCE

10) 1 X 12 (SEATED) + 0 (STANDING)

9) Vehicle Type: MINIBUS

11) Region: UMGUNGUNDLOVU

12.1 SWAYIMANE TO DURBAN VIA HAMMERSDALE AND PINETOWN.

OUTBOUND FROM: APPROVED TAXI RANK AT SWAYIMANE, LEFT INTO P423 LEFT INTO NAGEL DAM RD (MR1-3), RIGHT INTO R 103 INTO KELLY RD TO APPROVED TAXI RANK AT HAMMERSDALE DROP OFF PASSENGERS. NO PICKING UP AT HAMMERSDALE. RETURN TO R 103 RIGHT ONTO N3, LEFT AT M13 TAKE PINETOWN / WESTMEAD OFF RAMP, LEFT INTO OLD MAIN RD, RIGHT INTO MOODIE ST, RIGHT INTO HILL ST, LEFT INTO LINK RD TO APPROVED TAXI RANK AT PINETOWN. DROP OFF ONLY NO PICKING UP AT PINETOWN. INTO CHAPEL ST, RIGHT INTO CROMPTON ST, LEFT INTO M13, INTO N3, LEFT INTO M4, RIGHT INTO MARKET RD, RIGHT INTO UNIVERSITY AVE, RIGHT INTO LANCERS RD TO APPROVED RANK IN DURBAN, LANCERS RD RANK.

INBOUND FROM: LANCERS RD RANK DURBAN, LEFT INTO WARWICK AVE, LEFT ONTO N3 NORTHBOUND, TAKE CATO RIDGE OFF RAMP, RIGHT INTO R 103, LEFT INTO NAGEL DAM RD, RIGHT INTO P423 TO APPROVED TAXI RANK IN SWAYIMANE. DROP OFF ON ROADS D1017, D457, D 1019 AND D1013 IN SWAYIMANE PERMITTED.

ALTERNATIVE INBOUND ROUTE:

FROM LANCERS RD RANK DURBAN, LEFT INTO WARWICK AVE INTO N3 NORTHBOUND, TAKE OFF RAMP AT GREYTOWN RD PIETERMARITZBURG INTO R33 RIGHT INTO R614 RIGHT INTO WINDYHILL RD LEFT INTO D599 TO APPROVED TAXI RANK AT SWAYIMANE.

12.2 WARTBURG TO GREYTOWN.

OUTBOUND FROM: APPROVED TAXI RANK IN WARTBURG INTO MILL RD, RIGHT INTO R614, RIGHT INTO NOODSBURG RD, LEFT INTO KHAMANZI RD, RIGHT INTO R33, RIGHT ONTO SERGEANT ST, TO APPROVED TAXI RANK IN GREYTOWN.

INBOUND FROM: APPROVED TAXI RANK IN GREYTOWN, INTO SERGEANT ST INTO R 33 INTO KHAMANZI RD, INTO NOODSBURG RD, INTO D681, INTO R614, INTO MILL RD TO APPROVED TAXI RANK IN WARTBURG.

12.3 WARTBURG TO DALTON.

FROM APPROVED TAXI RANK IN WARTBURG INTO MILL RD, RIGHT INTO R 614, LEFT INTO D681 INTO NOODSBURG RD LEFT INTO DALTON TO APPROVED TAXI RANK AT DALTON.

INBOUND ROUTE.

FROM APPROVED TAXI RANK AT DALTON, INTO NOODSBURG RD INTO D681INTO R614 INTO MILL RD TO APPROVED TAXI RANK AT WARTBURG.

12.4 WARTBURG TO NEW HANOVER

OUTBOUND ROUTE: FROM APPROVED TAXI RANK AT WARTBURG INTO MILL RD, LEFT INTO R 614, RIGHT INTO SCHROEDER'S RD, LEFT INTO R 33 LEFT TO APPROVED TAXI RANK AT NEW HANOVER.

INBOUND ROUTE: FROM APPROVED TAXI RANK AT NEW HANOVER INTO R 33 INTO SCHROEDER RD INTO R 614, INTO MILL RD TO APPROVED TAXI RANK AT WARTBURG.



LGKZNG26-2018-OCT

REGION: ALL

WARTBURG TO PIETERMARITZBURG OUTBOUND ROUTE: FROM APPROVED TAXI RANK AT WARTBURG INTO MILL RD, LEFT INTO R614, LEFT INTO R33 INTO OLD GREYTOWN RD, INTO CHURCH ST, LEFT INTO MARKET ST RANK DROP OFF AT MARKET RANK, LEFT INTO LONG MARKET ST, LEFT INTO RETIEF ST, RIGHT INTO BERG ST TO CHURCH ST RANK NO 5 BELOW EAST ST. INBOUND ROUTE: FROM CHURCH ST RANK NO 5 INTO EAST ST, INTO CHURCH ST, INTO GREYTOWN RD, INTO R33 RIGHT INTO R614 TO APPROVED TAXI RANK AT WARTBURG.

12.6 SWAYIMANE TO PIETERMARITZBURG.

OUTBOUND ROUTE: FROM APPROVED TAXI RANK AT SWAYIMANE INTO P423, LEFT INTO R614, LEFT INTO R33 INTO GREYTOWN RD, INTO CHURCH STREET, TURN RIGHT INTO RETIEF ST, RIGHT INTO BERG ST TO CHURCH ST RANK NO.5.

INBOUND ROUTE: FROM CHURCH ST RANK NO 5 INTO EAST ST, INTO CHURCH ST, INTO GREYTOWN RD, INTO R33 RIGHT INTO R614 INTO P423 TO APPROVED TAXI RANK AT SWAYIMANE.



LGKZNG26-2018-OCT

REGION: ALL

1) Application Number: APP0103993

 Applicant: MM DLAMINI ID NO. 7210085419081

Association: ESTCOURT DISTRICT TAXI ASSOCIATION

2) Gazette Number: LGKZNG26-2018-OCT

4) Applicant Address: P.O. BOX 54262 ESTCOURT KWAZULU-NATAL

3310

5) Existing Licence Holder: NOT APPLICABLE

ID NO. NOT APPLICABLE

6) Existing Licence Holder Address:

NOT APPLICABLE

7) Type of application: NEW OPERATING LICENCE 8) Operating Licence Number: LKNKZN0110829

9) Vehicle Type: MINIBUS 10) 1 X 15 (SEATED) + 0 (STANDING)

11) Region: UTHUKELA

12.1 ROUTE 25.

MHUBHENI TO ESCOURT

From Mhubheni Taxi Rank into D1381 loading and offloading along the way. Pass Greystone, Hilton Farm, Wembezi offloading and turn right into P29 Ntabamhlophe Road, offloading, into Martin Road, Hellet Road, Richmond Road, Connor Street, and turn left into Alexandra Street into Taxi Rank and return along the forward route in reverse.

25.1 ALTERNATIVE ROUTE

From Mhubheni along P17, Dalton, loading and offloading along the way, pass Greystone, Blue Haze, into P29 Ntabamhlophe Road, into Martin Road, Hellet Road, Connor Street, and turn left into Alexandra Street, into Taxi Rank, offloading, loading and return.

25.2 ALTERNATIVE ROUTE

From P29 into Harry Miller Road, right into Subway Road, right into Albert Street, left into Phillip Street, into Alexandra Street, into the Taxi Rank and return.

25.3 ALTERNATIVE ROUTE

From P29. into Hary Miller Road, into Subway Road,into Albert Street into Phillips Street into Alexandra Street into Taxi Rank and return.

SETTING DOWN AND PICKING UP PASSENGERS:

- Bacon Factory Road R103 into Connor Street into Alexandra Street into Taxi Rank.
- 2. Narrowtex into Loskop Road;
- 3. Masonite into Broomcliffe Road:
- 4. Masonite into Bank Road; and
- 5. Mosaic into Bank Road



LGKZNG26-2018-OCT

REGION: ALL

12.2 CONDITIONS -

CONDITIONS/RESTRICTIONS

- 1. Passengers may be picked up and / or set down only designated Taxi Ranks or Taxi Stops, which shall exclude Bus Stops.
- On the inbound trip to Durban, Pietermaritzburg, Empangeni, Vereeniging, Vryheid, Ladysmith, Qwaqwa, Newcastle, and Johannesburg no passengers may be picked up enroute from leaving the magisterial of Escourt until reaching the destination rank.
- 3. On the return trip to Dundee, no passengers may be set down until reaching the Magisterial District of Escourt.
- Entry or ranking on private property is not permitted without the written permission of the landlord, a copy of which must be supplied to the Board before uplifting the operating licence
- Without having entered into an agreement with the other operators on a common route, as contemplated by Section 88
 - (2) (b) of Act 22 of 2000, picking up or setting down of passengers on such route is not permitted. A copy of such agreement must be supplied to the Board.
- At ranks, whether on-street or off-street, only the taxis that can be accommodated in the demarcated area may occupy the rank, excess vehicles must hold elsewhere at designated holding arrears.
- 7. Rank permits or letters of authority must be produced when uplifting, in respect of all ranks in Municipal arrears, in particular major towns and cities and in particular in respect of inter-provincial destinations.
- 8. The vehicle must be covered by motor vehicle insurance as well as personal liability insurance.
- 9. The allocation of any route or portion of he route is subject to the condition that has been approved and allocated in good faith and such route will be invalid should it transpire that the route or portion thereof will, or has caused conflict due to it having been approved based on incorrect or false information supplied to the Board, or as a result of an error. In such instance the operating licence must bereturned to the Board for correction.



LGKZNG26-2018-OCT

REGION: ALL

1) **Application Number: APP0103999**

Applicant: TF MAPHUMULO 3) ID NO. 7205050502085

Association: LAMONTVILLE TAXI OWNERS

ASSOCIATION

5) **Existing Licence Holder:** S MAPHUMULO

ID NO. 6703205513081

2) Gazette Number: LGKZNG26-2018-OCT

Applicant Address: 4) PO BOX 42083 LAMONTVILLE **DURBAN** 4027

6) **Existing Licence Holder Address:**

> 1741 LUSHOZI ROAD LAMONTVILLE, DURBAN KWAZUI U-NATAI **KWA-ZULU NATAL**

4027

7) Type of application: DECEASED TRANSFER AND NEW

OPERATING LICENCE Vehicle Type: MINIBUS

10) 1 X 15 (SEATED) + 0 (STANDING)

Operating Licence Number: LKNKZN0127913

11) Region: NINGIZMU 2

9)

12.1 APPROVED ROUTES LAMONTVILLE TAXI OWNERS ASSOCIATION

LAMONTVILLE TO DURBAN:

- 1. Join Lushezi Road, turn left Hadebe Street ? Mbhele Street. Join Mhlongo Road, turn left Hull Road, right Kaula Road, left to Kulu Street, Gwala Street, Right into Hull Road, into Pendlebury Road, into Himalayas Road, turn left into the on-ramp to Inkosi Albert Luthuli Freeway (M4), left into Moore Road off-ramp, along Moore Road, right into Warwick Avenue and proceed turning right into Tomato Hall Taxi Rank in Warwick Avenue.
- 2. Same as above, Warwick Avenue, right into Alice Street, right into Soldier's Way and proceed to Soldier's Way Taxi Rank. ALTERNATIVE (1) (M4), right into West Street, right into Point Road, right into Bay Terrace, right into Shepstone Street, left into Pine Street, right into Field Street and proceed to Soldier's Way Taxi Rank.

OR

Along Pine Street, right into Russell Street, left into Leopold Street, left into Market Road, right into a service road behind English Market and proceed to Tomato Hall Taxi Rank in Warwick Avenue.

RESTRICTION: {No picking up of passengers along West Street}.

3. SWINTON ROAD (S.J. SMITH HOSTEL) TO DURBAN

From Swinton Road Rank either across to Leicester Road, right Grimsby Road to join South Coast road, or right Pendlebury Road, left to South Coast Road, left M7, right Sarnia Road, right Umbilo Road, right Berea Road, left Warwick Avenue, right Alice Street, right Soldier's Way, turn left to Commercial Road, right into Walnut Road, right into Pine Street, right into Field Street, and proceed to Soldier's Way Taxi Rank or Tomato Hall Taxi Rank using ALTERNATIVE Route (1) above.

RETURN JOURNEY

4. DURBAN TO LAMONTVILLE

Tomato Hall Taxi Rank (Warwick Avenue) West Street, right into Williams Road, left into Moore Road, into Inkosi Albert Luthulu Freeway (M4), left into Himalayas Road, off-ramp, right into Himalayas Road, into Pendlebury Road, into Hull Road and proceed to Lamontville using route (1) or (4) in reverse.



LGKZNG26-2018-OCT

REGION: ALL

12.2 Route 3 - LAMONTVILLE TO MEREBANK

From Lamontville / Gijima / Mathebula Road, join Lushezi Road, turn left into Hadebe Street, right into Mbhele Street and joing Mhlongo Road, left into Hull Road or right into Kaula Road, left into Kulu Street, left into Gwala Street, right into Hull Road and into Pendlebury Road, turn left into Leicester Road, left into Crewe Road, drop off and back to Leicester Road, left into Pendlebury Road, left into South Coast Road, left into Grimsby Road, left into Leicester, right into Grimsby Road, right into South Coast Road and proceed to an Approved Taxi Rank on South Coast Road

RETURN JOURNEY - DURBAN TO LAMONTVILLE

Tamato Hall Taxi Rank (Warwick Avenue) West Street, right into Williams Road, left into Moore Road, into Inkosi Albert Luthuli Freeway (M4), left into Himalayas Road, off ramp, right into Himalayas Road, into Pendlebury Road, into Hull Road and proceed to Lamontville using the Route 1 or 4 IN REVERSE

SOLDIERS WAY TAXI RANK TO LAMONTVILLE

Soldiers Way, right into Pine Street, left into Broad Street, right into Smith Street into Inkosi Albert Luthuli Freeway (M4)

OR:

Field Street, left into Leopold Street, left into Market Road, into Williams Road, left into Moore Road, into Inkosi Albert Luthuli (M4), left into Himalayas Road, off-ramp right into Himalaya Road, Pendlebury Road, into Hull Road and proceed to Lamontville using routes 1 OR 4

12.3 6. SOLDIER'S WAY TAXI RANK TO LAMONTVILLE

Soldier's Way, right into Pine Street, left into Broad Street, right into Smith Street into Inkosi Albert Luthuli Freeway (M4)

OR

Field Street, left into Leopold Street, left into Market Road, into Williams Road, left into Moore Road into Inkosi Albert Luthuli (M4) left into Himalaya Road off-ramp, right into Himalaya Road, Pendlebury Road into Hull Road and proceed to Lamontville using routes (1) or (4).



LGKZNG26-2018-OCT

REGION: ALL

1) **Application Number: APP0104005**

Applicant: NM KUBHEKA 3) ID NO. 5502060437084

Association: NQUTHU DISTRICT PIONEERS TAXI

ASSOC.

5) **Existing Licence Holder: NOT APPLICABLE**

ID NO. NOT APPLICABLE

2) Gazette Number: LGKZNG26-2018-OCT

4) Applicant Address: P O BOX 1423 **NQUTHU KWA-ZULU NATAL**

3135

6) **Existing Licence Holder Address:**

NOT APPLICABLE

Type of application: NEW OPERATING LICENCE 7)

9) Vehicle Type: MINIBUS 11) Region: UMZINYATHI

Operating Licence Number: 8)

LGKZN0203000198

1 X 15 (SEATED) + 0 (STANDING) 10)

12.1 CONDITIONS/RESTRICTIONS

1. PASSENGERS MAY BE PICKED UP AND / OR SET DOWN ONLY DESIGNATED TAXI RANKS OR TAXI STOPS, WHICH SHALL EXCLUDE BUS STOPS.

2. ON THE INBOUND TRIP TO DURBAN, PIETERMARITZBURG, EMPANGENI, NEWCASTLE, VRYHEID, DUNDEE, LADYSMITH, AND JOHANNESBURG NO PASSENGERS MAY BE PICKED UP ON ROUTE FROM LEAVING THE MAGISTERIAL OF NQUTHU UNTIL REACHING THE DESTINATION RANK.

3. ON THE RETURN TRIP TO NQUTHU, NO PASSENGERS MAY BE SET DOWN UNTIL REACHING THE MAGISTERIAL DISTRICT OF NQUTHU.

4. ENTRY OR RANKING ON PRIVATE PROPERTY IS NOT PERMITTED WITHOUT THE WRITTENPERMISSION OF THE LANDLORD, A COPY OF WHICH MUST BE SUPPLIED TO THE BOARD BEFORE UPLIFTING THE OPERATING LICENCE

5. WITHOUT HAVING ENTERED INTO AN AGREEMENT WITH THE OTHER OPERATORS ON A COMMON ROUTE, AS CONTEMPLATED BY SECTION 88 (2) (B) OF ACT 22 OF 2000, PICKING UP OR SETTING DOWN OF PASSENGERS ON SUCH ROUTE IS NOT PERMITTED. A COPY OF SUCH AGREEMENT MUST BE SUPPLIED TO THE BOARD.

6. AT RANKS, WHETHER ON-STREET OR OFF-STREET, ONLY THE TAXIS THAT CAN BE ACCOMMODATED IN THE DEMARCATED AREA MAY OCCUPY THE RANK, EXCESS VEHICLES MUST HOLD ELSEWHERE AT DESIGNATED HOLDING ARREARS.

7. RANK PERMITS OR LETTERS OF AUTHORITY MUST BE PRODUCED WHEN UPLIFTING, IN RESPECT OF ALL RANKS IN MUNICIPAL ARREARS, IN PARTICULAR MAJOR TOWNS AND CITIES AND IN PARTICULAR IN RESPECT OF INTER-PROVINCIAL DESTINATIONS.

8. THE VEHICLE MUST BE COVERED BY MOTOR VEHICLE INSURANCE AS WELL AS PERSONAL LIABILITY INSURANCE

9. THE ALLOCATION OF ANY ROUTE OR PORTION OF HE ROUTE IS SUBJECT TO THE CONDITION THAT HAS BEEN APPROVED AND ALLOCATED IN GOOD FAITH AND SUCH ROUTE WILL BE INVALID SHOULD IT TRANSPIRE THAT THE ROUTE OR PORTION THEREOF WILL, OR HAS CAUSED CONFLICT DUE TO IT HAVING BEEN APPROVED BASED ON INCORRECT OR FALSE INFORMATION SUPPLIED TO THE BOARD, OR AS A RESULT OF AN ERROR. IN SUCH INSTANCE THE OPERATING LICENCE MUST BE RETURNED TO THE BOARD FOR CORRECTION.

12.2 FROM NQUTHU TAXI RANK INTO AND ALONG R68 TO BABANANGO, RIGHT INTO R34, PASSING THROUGH MELMOTH, RIGHT INTO R66 PASSING THROUGH ESHOWE, PROCEED ALONG R66, RIGHT INTO R102 TO NGINGINDLOVU AND PROCEED TO STANGER ALONG R102 PASSING THROUGH STANGER AND TO N2, RIGHT INTO R1020/N2 AND PROCEED DIRECT TO DURBAN INTO R102 INTO UMNGENI ROAD (R102) SETTING DOWN AT DURBAN STATION AND PROCEED ALONG UMNGENI ROAD INTO SOLDIERS WAY, RIGHT INTO LEOPOLD STREET, LEFT INTO MARKET STREET, RIGHT INTO SMITH STREET, RIGHT INTO WARWICK AVENUE, INTO UNIVERSITY AVENUE TAXI RANK AND RETURN ALONG WARWICK AVENUE, RIGHT INTO ALICE STREET, LEFT INTO ALBERT STREET, RIGHT INTO UMNGENI ROAD AND RETURN TO NOUTHU ALONG THE FORWARD ROUTE IN REVERSE

12.3 FROM NQUTHU TAXI RANK INTO AND ALONG INTO AND ALONG P54 TO BLOOD RIVER, INTO R34 (P41),INTO R37,LEFT INTO N11 AND PROCEED TO NEWCASTLE,INTO ALLEN STREET AT THE LAST ROBOT TURN LEFT AND RIGHT TO NEWCASTLE TAXI RANK RETURN TO NQUTHU ALONG THE FORWARD ROUTE IN REVERSE.

FROM NQUTHU TO EMONDLO TAXI RANK ALONG P54, TURN OFF AT MASONDO CROSSING WHICH 12.4 BECOMES R9 PICKING UP AND DROPPING OFF EN ROUTE AND RETURN ALONG THE FORWARD ROUTE IN REVERSE.



LGKZNG26-2018-OCT

REGION: ALL

| 12.5 | NQUTHU TO VRYHEID | | | | |
|------|---|--|--|--|--|
| | FROM NQUTHU INTO AND ALONG P54, TURN OFF AT MASONDO CROSSING WHICH BECOMES R9, PROCEED ALONG MONDLO/GOBINSIMBI WHICH BECOMES R14 AND PROCEED TO JUNCTION OF VRYHEID AND MELMOTH ROADS WHICH BECOMES R43 AND PROCEED TO UTRECHT STREET IN VRYHEID.AT THE FIRST ROBOT, TURN RIGHT AND SHORT LEFT VRYHEID TAXI RANK AND RETURN ALONG THE FORWARD ROUTE IN REVERSE. | | | | |
| 12.6 | NQUTHU TO NKANDLA | | | | |
| | FROM NQUTHU TAXI RANK INTO AND ALONG R68 TO FORT LOUIS,INTO AND ALONG P50-3 STRAIGHT TO NKANDLA TAXI RANK AND RETURN ALONG THE FORWARD ROUTE IN REVERSE. | | | | |
| 12.7 | FROM NQUTHU TAXI RANK ALONG THE SAME ROUTE AS IN 3ABOVE,UP TO NKWALINI ALONG R66 AT KWALINI TURN LEFT INTO AND ALONG R34,WHICH BECOMES MAIN ROAD AND PROCEED DIRECT TO EMPANGENI TAXI RANK AND RETURN THE FORWARD ROUTE IN REVERSE. | | | | |



LGKZNG26-2018-OCT

REGION: ALL

1) Application Number: APP0104008

3) Applicant: BC NGWENYA ID NO. 6512175527082

Association: NQUTHU DISTRICT PIONEERS TAXI

ASSOC.

9)

5) Existing Licence Holder: V DLAME

ID NO. 6404025617083

2) Gazette Number: LGKZNG26-2018-OCT

4) Applicant Address: P.O BOX 16 NQUTHU

3135

6) Existing Licence Holder Address:

P.O. BOX 436 NQUTHU KWAZULU-NATAL

3135

7) Type of application: NORMAL TRANSFER 8) Operating Licence Number:

LGKZN0203000379

10) 1 X 13 (SEATED) + 0 (STANDING)

11) Region: UMZINYATHI

Vehicle Type: MINIBUS

12.1 CONDITIONS/RESTRICTIONS

1. PASSENGERS MAY BE PICKED UP AND / OR SET DOWN ONLY DESIGNATED TAXI RANKS OR TAXI STOPS. WHICH SHALL EXCLUDE BUS STOPS.

2. ON THE INBOUND TRIP TO DURBAN, PIETERMARITZBURG, EMPANGENI, NEWCASTLE, VRYHEID, DUNDEE, LADYSMITH, AND JOHANNESBURG NO PASSENGERS MAY BE PICKED UP ON ROUTE FROM LEAVING THE MAGISTERIAL OF NOUTHU UNTIL REACHING THE DESTINATION RANK.

3. ON THE RETURN TRIP TO NQUTHU, NO PASSENGERS MAY BE SET DOWN UNTIL REACHING THE MAGISTERIAL DISTRICT OF NQUTHU.

4. ENTRY OR RANKING ON PRIVATE PROPERTY IS NOT PERMITTED WITHOUT THE WRITTENPERMISSION OF THE LANDLORD, A COPY OF WHICH MUST BE SUPPLIED TO THE BOARD BEFORE UPLIFTING THE OPERATING LICENCE

5. WITHOUT HAVING ENTERED INTO AN AGREEMENT WITH THE OTHER OPERATORS ON A COMMON ROUTE, AS CONTEMPLATED BY SECTION 88 (2) (B) OF ACT 22 OF 2000, PICKING UP OR SETTING DOWN OF PASSENGERS ON SUCH ROUTE IS NOT PERMITTED. A COPY OF SUCH AGREEMENT MUST BE SUPPLIED TO THE BOARD.

6. AT RANKS, WHETHER ON-STREET OR OFF-STREET, ONLY THE TAXIS THAT CAN BE ACCOMMODATED IN THE DEMARCATED AREA MAY OCCUPY THE RANK, EXCESS VEHICLES MUST HOLD ELSEWHERE AT DESIGNATED HOLDING ARREARS.

7. RANK PERMITS OR LETTERS OF AUTHORITY MUST BE PRODUCED WHEN UPLIFTING, IN RESPECT OF ALL RANKS IN MUNICIPAL ARREARS, IN PARTICULAR MAJOR TOWNS AND CITIES AND IN PARTICULAR IN RESPECT OF INTER-PROVINCIAL DESTINATIONS.

8. THE VEHICLE MUST BE COVERED BY MOTOR VEHICLE INSURANCE AS WELL AS PERSONAL LIABILITY INSURANCE.

9. THE ALLOCATION OF ANY ROUTE OR PORTION OF HE ROUTE IS SUBJECT TO THE CONDITION THAT HAS BEEN APPROVED AND ALLOCATED IN GOOD FAITH AND SUCH ROUTE WILL BE INVALID SHOULD IT TRANSPIRE THAT THE ROUTE OR PORTION THEREOF WILL, OR HAS CAUSED CONFLICT DUE TO IT HAVING BEEN APPROVED BASED ON INCORRECT OR FALSE INFORMATION SUPPLIED TO THE BOARD, OR AS A RESULT OF AN ERROR. IN SUCH INSTANCE THE OPERATING LICENCE MUST BE RETURNED TO THE BOARD FOR CORRECTION.

- 12.2 FROM NQUTHU TAXI RANK TO POINT WITHIN THE PROVINCE OF KZN ONLY. NO PICKING UP OR SETTING DOWN OF PASSENGERS EN ROUTE.
- 12.3 FROM NQUTHU TAXI RANK INTO AND ALONG R68 TO BABANANGO, RIGHT INTO R34,PASSING THROUGH MELMOTH, RIGHT INTO R66 PASSING THROUGH ESHOWE, PROCEED ALONG R66,RIGHT INTO R102 TO NGINGINDLOVU AND PROCEED TO STANGER ALONG R102,PASSING THROUGH STANGER AND TO N2,RIGHT INTO R1020/N2 AND PROCEED DIRECT TO DURBAN INTO R102 INTO UMNGENI ROAD (R102) SETTING DOWN AT DURBAN STATION AND PROCEED ALONG UMNGENI ROAD INTO SOLDIERS WAY, RIGHT INTO LEOPOLD STREET, LEFT INTO MARKET STREET,RIGHT INTO SMITH STREET,RIGHT INTO WARWICK AVENUE, INTO UNIVERSITY AVENUE TAXI RANK AND RETURN ALONG WARWICK AVENUE, RIGHT INTO ALICE STREET, LEFT INTO ALBERT STREET,RIGHT INTO UMNGENI ROAD AND RETURN TO NQUTHU ALONG THE FORWARD ROUTE IN REVERSE.
- 12.4 FROM NQUTHU TAXI RANK INTO AND ALONG INTO AND ALONG P54 TO BLOOD RIVER,INTO R34 (P41),INTO R37,LEFT INTO N11 AND PROCEED TO NEWCASTLE,INTO ALLEN STREET AT THE LAST ROBOT TURN LEFT AND RIGHT TO NEWCASTLE TAXI RANK RETURN TO NQUTHU ALONG THE FORWARD ROUTE IN REVERSE.



LGKZNG26-2018-OCT

REGION: ALL

| 12.5 | FROM NQUTHU TO EMONDLO TAXI RANK ALONG P54,TURN OFF AT MASONDO CROSSING WHICH BECOMES R9 PICKING UP AND DROPPING OFF EN ROUTE AND RETURN ALONG THE FORWARD ROUTE IN REVERSE. |
|------|--|
| 12.6 | NQUTHU TO VRYHEID FROM NQUTHU INTO AND ALONG P54,TURN OFF AT MASONDO CROSSING WHICH BECOMES R9,PROCEED ALONG MONDLO/GOBINSIMBI WHICH BECOMES R14 AND PROCEED TO JUNCTION OF VRYHEID AND MELMOTH ROADS WHICH BECOMES R43 AND PROCEED TO UTRECHT STREET IN VRYHEID.AT THE FIRST ROBOT, TURN RIGHT AND SHORT LEFT VRYHEID TAXI RANK AND RETURN ALONG THE FORWARD ROUTE IN REVERSE. |
| 12.7 | NQUTHU TO NKANDLA FROM NQUTHU TAXI RANK INTO AND ALONG R68 TO FORT LOUIS,INTO AND ALONG P50-3 STRAIGHT TO NKANDLA TAXI RANK AND RETURN ALONG THE FORWARD ROUTE IN REVERSE. |
| 12.8 | FROM NQUTHU TAXI RANK ALONG THE SAME ROUTE AS IN 3ABOVE,UP TO NKWALINI ALONG R66 AT KWALINI TURN LEFT INTO AND ALONG R34,WHICH BECOMES MAIN ROAD AND PROCEED DIRECT TO EMPANGENI TAXI RANK AND RETURN THE FORWARD ROUTE IN REVERSE. |



LGKZNG26-2018-OCT

REGION: ALL

1) **Application Number: APP0104017**

3) **Applicant: TL CIBANE** ID NO. 4712250784085

Association: UMLAZI A B C AND W TAXI OWNERS

ASSOCIATION

Existing Licence Holder: NOT APPLICABLE 5) **ID NO. NOT APPLICABLE**

2) Gazette Number: LGKZNG26-2018-OCT

4) Applicant Address: **B 30 UMLAZI TOWNSHIP UMLAZI DURBAN KWA-ZULU NATAL** 4031

6) **Existing Licence Holder Address:**

NOT APPLICABLE

Type of application: NEW OPERATING LICENCE 7)

9) Vehicle Type: MINIBUS

8) **Operating Licence Number:** LGKZN1203000543

10) 1 X 15 (SEATED) + 0 (STANDING)

11) Region: NINGIZMU 2

FROM EMAWELENI TAXI RANK ALONG ANY OF THE ROUTES TO MANGOSUTHU HIGHWAY, ALONG 12.1 MANGOSUTHU HIGHAY, INTO R102, LEFT INTO HIMALAYAS ROAD OFF RAMP, RIGHT INTO HIMALAYAS ROAD, LEFT INTO CHIEF ALBERT LUTHULI FREEWAY (M4), RIGHT INTO WEST STREET, RIGHT INTO POINT ROAD, RIGHT INTO BAY TERRACE, RIGHT INTO SHEPSTONE ROAD, LEFT INTO PINE STREET, INTO RUSSELL STREET, AND PROCEED TO THE RANK IN RUSSELL STREET FROM EMAWELWENI TAXI RANK ALONG ANY OF THE ROUTES INTO AND ALONG MANGOSUTHU HIGHWAY, LEFT INTO PRINCE MSHIYENI HOSPITAL AND RETURN, TURNING RIGHT INTO MANGOSUTHU HIGHWAY, LEFT INTO SIBUSISO MDAKANE ROAD. INTO PRINCE MCWAYIZENI ROAD. PROCEED TO

EZIMBUZINI TAXI RANK AND RETURN TO EMAWELWENI TAXI RANK ALONG THE SAME ROUTE IN REVERSE."4. RETURN JOURNEY: DURBAN TO UMLAZI (A,B,C & W) "FROM THE TAXI RANK ON RUSSELL STREET, ALONG RUSSELL STREET, LEFT INTO LEOPOLD STREET, INTO MARKET ROAD, INTO CHIEF ALBERT LUTHULI FREEWAY (M4), INTO MANGOSUTHU HIGHWAY (M30) OFF RAMP, INTO MANGOSUTHU HIGHWAY, RIGHT INTO SOLOMON MAHLANGU ROAD, AND PROCEED ALONG ANY OF ROUTES IN REVERSE TO THE STARTING

POINT FROM EZIMBUZINI TAXI RANK, RIGHT INTO PRINCE MCWAYIZENI ROAD, INTO SIBUSISO MADAKANE ROAD, LEFT INTO MANGOSUTHU HIGHWAY, RIGHT INTO SOLOMON MAHLANGU ROAD, LEFT INTO VENIYENI ROAD AND PROCEED ALONG ROUTES (1) OR (2) TO THE STARTING POINT.

- FROM EMAWELENI TAXI RANK (ON ROAD 2003), ALONG ROAD 2003, RIGHT INTO BLESSING MABASO 12.2 ROAD, RIGHT INTO ROAD 336, RIGHT INTO ROAD NO.304, RIGHT INTO VENIYENI, RIGHT INTO SOLOMON MAHLANGU, LEFT INTO MANGOSUTHU HIGHWAY.
- 12.3 FROM EMAWELWENI TAXI RANK (ON ROAD 2003) ALONG ROAD 2003, LEFT INTO VENIYENI ROAD, RIGHT INTO ROAD NO.403 AND RETURN, RIGHT INTO SOLOMON MAHLANGU, LEFT INTO MANGOSUTHU HIGHWAY.
- 12.4 DURBAN TO UMLAZI (A,B,C & W)

FROM THE TAXI RANK ON RUSSELL STREET, ALONG RUSSELL STREET, LEFT INTO LEOPOLD STREET, INTO MARKET ROAD, INTO CHIEF ALBERT LUTHULI FREEWAY (M4), INTO MANGOSUTHU HIGHWAY (M30) OFF RAMP, INTO MANGOSUTHU HIGHWAY, RIGHT INTO SOLOMON MAHLANGU ROAD, AND PROCEED ALONG ANY OF ROUTES (1) OR (2) IN REVERSE TO THE STARTING POINT. EZINMBUZINI TO UMLAZI (A, B, C & W)

FROM EZIMBUZINI TAXI RANK, RIGHT INTO PRINCE MCWAYIZENI ROAD, INTO SIBUSISO MADAKANE ROAD, LEFT INTO MANGOSUTHU HIGHWAY, RIGHT INTO SOLOMON MAHLANGU ROAD, LEFT INTO VENIYENI ROAD AND PROCEED ALONG ROUTES (1) OR (2) TO THE STARTING POINT.

2)



GAZETTE

LGKZNG26-2018-OCT

REGION: ALL

Gazette Number: LGKZNG26-2018-OCT

1) Application Number: APP0104020

Applicant: ST MABASO ID NO. 5906045341081

Association: MONDLO & DISTRICT TAXI OWNERS

ASSOCIATION

3)

4) Applicant Address:

> **PO BOX 689 EMONDLO KWAZULU-NATAL**

5) Existing Licence Holder: NOT APPLICABLE

ID NO. NOT APPLICABLE

Existing Licence Holder Address: 6)

NOT APPLICABLE

7) Type of application: NEW OPERATING LICENCE

Operating Licence Number: 8)

LGKZN0803000576

9) Vehicle Type: MINIBUS 10) 1 X 13 (SEATED) + 0 (STANDING)

11) Region: ZULULAND

MONDLO TO DUNDEE 12.1

> FROM MONDLO TAXI RANK, LEFT TO 3RD AVENUE TO GOBINSIMBI, PICKING UP PASSENGERS. JOINING P411 ROAD, PASS POLICE STATION TO GRACE, RIGHT TURN TO P54 TO BLOOD RIVER, TURN LEFT TO R33 TO KINGSLEY, TAYSIDE, PROCEED WITH R33 / R68 TO DUNDEE TAXI RANK AND BACK THE SAME ROUTE WITH PASSENGERS.

12.2 MONDLO TO DURBAN.

> STARTING POINT: MONDLO TAXI RANK, RIGHT TO 3RD AVENUE, PICKING UP FROM ALL WARDS JOINING P463, TURN RIGHT TO R34, PASS GLUCKSTADT TO MELMOTH, JOINING R68 TO NDUNDULU TO NKWALINI TO ESHOWE, TO GINGINDLOVU, RIGHT TO DOKODWENI TO N2, MANDINI TO ULTRA CITY STOP FOR REFRESHMENTS, START BACK TO N2, PASS STANGER, LEFT TO BALLITO, RIGHT TO M4, PASS UMHLANGA ROCKS, RIGHT TO ARGYLE, LEFT TO UMNGENI ROAD, OFFLOAD PASSENGERS AT DURBAN STATION, PROCEED AND TURN RIGHT TO BEREA ROAD TO N3, RIGHT OLD MAIN ROAD TO HILL STREET PINETOWN TAXI RANK, AND BACK TO EMONDLO TAXI RANK, THE SAME ROUTE.

12.3 MONDLO TO VRYHEID

> STARTING POINT: MONDLO TAXI RANK, TURN RIGHT TO 3RD AVENUE, PROCEED TO P463, PICK UP PASSENGERS ON ALL WARDS, TURN LEFT TO R34, TURN RIGHT TO CRESCENT STREET, PASS MPOFINI SECONDARY SCHOOL, PASS VRYHEID STATION, PROCEED TO CHURCH STREET, DELIVERING PASSENGERS TO MASONS STREET, EAST STREET, HIGH STREET, PRESIDENT STREET, LÁNDROS STREET, DEPUTASIE STREET, WEST STREET, EMNET STREET, PARK STREET, EDWARD STREET, BACK TO CHURCH STREET AND CROSS UTRECHT STREET, TURN RIGHT TO SHOPRITE TAXI RANK, SECOND ROUTE ENTERING VRYHEID, FROM R34, PASS LAKE SIDE, PROCEEDED TO EAST CROSS SOUTH STREET, UITLANDER, HEREN, AFRIKANER, BOREN, MARKET STREET, UTRECHT TO VRYHEID HOSPITAL AND PRISON, BACK TO EAST STREET, TURN RIGHT TO HLOBANE STREET, SMALL STREET, LANDROS STREET, LEFT TO UTRECHT STREET, RIGHT SHOPRITE TAXI RANK, BACK TO MONDLO ALONG THE SAME ROUTE.

12.4 MONDLO TO NEWCASTLE

> MONDLO TAXI RANK, LEFT TO 3RD AVENUE, RIGHT TO GOBINSIMBI STREET, PASS POLICE STATION, PROCEED TO P411, RIGHT TO P54, PASS BLOOD RIVER STORE, CROSS R33 TO R34, TURN LEFT TO R37. PASS NINE MILE. LEFT TO N11. TURN TO ALLEN STREET AT THE LAST ROBOT. TURN LEFT AND RIGHT TO NEWCASTLE TAXI RANK AND RETURN WITH PASSENGERS THE SAME ROUTE.

12.5 MONDLO TO NCOME PRISON

> FROM MONDLO TAXI RANK, PICK UP PASSENGERS, TURN RIGHT TO 3RD AVENUE, RIGHT TO GOBINSIMBI STREET, PASS MONDLO POLICE STATION TO P258, RIGHT P54, RIGHT TO D1311, OFF LOAD AND LOAD PASSENGERS, BACK TO P54 TO BLOOD RIVER STORE, OFF LOAD AND LOAD PASSENGERS, RIGHT TO R34, JOIN CHURCH STREET, LEFT TO LANDROS STREET, RIGHT TO SHOPRITE TAXI RANK, OFF LOAD PASSENGERS AND LOAD PASSENGERS, RETURN TO MONDLO TAXI RANK, THE SAME ROUTE.



LGKZNG26-2018-OCT

REGION: ALL

| 12.6 | MVUZINI TO VRYHEID | | | | |
|------|---|--|--|--|--|
| | FROM MVUZINI TAXI RANK, TURN LEFT TO UNNAMED DIRT ROAD, PASS EMADRESINI, PASS KWA MCHINSWAQNE CEMETRY, PROCEED TO 3RD AVENUE TO P463, PICKING UP PASSENGERS ON ALL MONDLO WARDS, LEFT TO R34, RIGHT TO CRESCENT STREET, PASS MPOFINI SECONDARY SCHOOL, PASS VRYHEID STATION, PROCEED TO CHURCH STREET, RIGHT TO LANDROS STREET, RIGHT TO SHOPRITE TAXI RANK, BACK TO MVUZINI TAXI RANK THE SAME ROUTES. | | | | |
| 12.7 | MONDLO TO MHLONGO FARM | | | | |
| | FROM MONDLO TAXI RANK, PICK UP PASSENGERS, TURN RIGHT TO 3RD AVENUE, LEFT TO GOBINSIMBI STREET, JOIN P258, LEFT D1360, LEFT TO D238, CONTINUE TO MHLONGO FARM TAXI RANK, OFF LOAD AND LOAD PASSENGERS, RETURN TO MONDLO THE SAME ROUTES. | | | | |
| 12.8 | 6. MONDLO TO NQUTU. | | | | |
| | STARTING POINT: MONDLO TAXI RANK, LEFT TO 3RD AVENUE TO GOBINSIMBI, PROCEED TO P258, PASS KWAMANYATHI BOTTLE STORE, PASS NTABABOMVU, TURN LEFT TO P54, PROCEED TO NQUTU, TURN LEFT TO TAXI RANK, RETURN BACK WITH PASSENGERS THE SAME ROUTE. | | | | |
| 12.9 | 10. MONDLO TO BLOODRIVER. | | | | |
| | FROM MONDLO TAXI RANK, PICK UP PASSENGERS, TURN RIGHT INTO 3RD AVENUE, TURN LEFT INTO GOBINSIMBI STREET, PASS POLICE STATION INTO P258, PASS GRACE, RIGHT P54, LEFT INTO BLOOD RIVER TAXI RANK, OFF LOAD AND PICK UP PASSENGERS, RETURN BACK TO MONDLO TAXI RANK ALONG THE SAME ROUTE | | | | |



LGKZNG26-2018-OCT

REGION: ALL

1) Application Number: APP0104031

> **Applicant: TJK NDEBELE** ID NO. 6708275359083

Association: ESTCOURT DISTRICT TAXI ASSOCIATION

2) Gazette Number: LGKZNG26-2018-OCT

Applicant Address: 4) P O BOX 1835 **ESTCOURT KWAZULU-NATAL**

3310

Existing Licence Holder: NOT APPLICABLE

ID NO. NOT APPLICABLE

6) **Existing Licence Holder Address:**

NOT APPLICABLE

Type of application: NEW OPERATING LICENCE 8) 7)

Operating Licence Number: LKNKZN0110809

9) Vehicle Type: MINIBUS TAXI

10) 1 X 9-16 (SEATED) + 0 (STANDING)

11) Region: UTHUKELA

12.1 ROUTE 0

3)

CHARTER SERVICE

From Estcourt Taxi Rank to point within the province KZN only. No picking or setting down of passengers en

route.

12.2 ROUTE 3.

DUTCH GOODHOME TO ESCOURT

From approved Taxi Rank in D1246, Dutch Googhome turn right to P29 loading towards Escourt pass Umtshezi High School, proceed along P29 offloading, pass Shayamoya, Newlands, Locksloy, Wembezi Township along P29 into Martin Road, Hellet Road, Richmond Road, Connor Street, turn left to Alexandra Street into Taxi Rank offload and load and return along forward route in reverse.

3.1 ALTERNATIVE ROUTE

From P29 into HARRY Miller Road, Albert Street, into Phillip Street into and along Alexandra Street, into Taxi

SETTING DOWN AND PICKING UP PASSENGERS:

- 1.Bacon Factory Road R103 into Connor Street into Alexandra
- Street into Taxi Rank.
- 2. Narrowtex into Loskop Road;
- 3. Masonite into Broomcliffe Road;
- 4. Mosaic into Bank Road; and

12.3 ROUTE 6.

ESCOURT TO BERGVILLE

From approved Taxi Rank in Escourt, into Alexandra Street, into Phillip Street, into Albert Street, into Loskop Road, into N3, into R74 Bergille, into R600, into Bergville Taxi Rank. Offload, loading and return along forward route in reverse.

6.1ALTERANTIVE ROUTE

From approved Taxi Rank in Escourt, into Alexandra Street, into Broomcliffe Road, turn right to Loskop Road into P10 pass Loskop, turn right into R600, turn left into R74, turn right into West Street, into Bergville Taxi Rank offload, loading and return along forward route in reverse.



LGKZNG26-2018-OCT

REGION: ALL

12.4 ROUTE 7. ESCOURT TO LADYSMITH

From approved Taxi Rank in Escourt (Alexandra), left into Harding Street, into R103 (Frere Road), right to Chievely and pass Colenso along R103, pass Roosbom, straight to Ladysmith into Queen Street, into Lyell Street, into Alfred Street into Taxi Rank offloading and proceed into Illing RoadTaxi Rank offloading, loading and return along forward route in reverse.

12.5 ROUTE 12.

ESCOURT TO VRYHEID

From approved Taxi Rank in Alexandra Street, left into Harding Street, into R74 to Colenso, into R103, into N11passing through Ladysmith, into R602, to Dundee offloading, driving along into R33, to Vryheid Taxi Rank direct, offloading, and loading and return along the forward route in reverse.

12.6 ROUTE 13.

ESCOURT TO GREYTOWN

From approved Taxi Rank in Escourt into Alexandra Street, turn right into Harding Street, left into Albert Street, right into Drummond Road, left into R103 and left into R74 and then R622 into Durban Street and turn right to Bell Street to Greytown Taxi Rank offloading, loading and return along forward route in reverse.

12.7 ROUTE 14.

ESCOURT TO NEWCASTLE

From approved Taxi Rank in Alexandra Street, left into Harding Street, left into Albert Street, right into Drummond left into R103, turn right into N11, into Short Street, left into Lyell Street, Crawshaw Road into Newcastle Road (N11) into approved Newcastle Taxi Rank and return along the forward route in reverse.

12.8 ROUTE 15.

ESCOURT TO DURBAN

From approved Taxi Rank in Escourt into Alexandra Street into Albert Street, into Drummond Road, into Lorne Street, into R103, into N3, turn left into Old Dutch Road, turn right into Market Road, towards Williams Road turn right behind English Market Complex, to Warwick Avenue, into University Lane, turn right to University Park Taxi Rank, no loading passengers along the way, offloading passengers at Rank No. 233 loading and return as per route 15.2.

15.1 ALTERNATIVE ROUTE

On leaving the N3, turn left to Berea South, turn right into Botanic Gardens, into Berea Road, and proceed along Berea Road, turn left to University Park Taxi Rank, offloading passengers at Rank No 233.

15.2 RETURN JOURNEY

Depart from Rank No. 233, turn right into Willis Road, turn left to Warwick Avenue, turn left into Cammongate Road, into the N3 and proceed direct into Escourt, entering along R103, and the remainder of the forward route in reverse.

12.9 ROUTE 16.

ESCOURT TO WEENEN

From approved Taxi rank in Escourt, Alexandra Street to Harding Street, right into Albert Street, into Drummond Street, into R103 turn right into R74 (Weenen), enter Weenen into Adries Pretorious Street, into Bell Street, join Valley Street, enter Taxi Rank offloading, loading and return along forward route on reverse.



LGKZNG26-2018-OCT

REGION: ALL

12.10 CONDITIONS -

CONDITIONS/RESTRICTIONS

- 1. Passengers may be picked up and / or set down only designated Taxi Ranks or Taxi Stops, which shall exclude Bus Stops.
- On the inbound trip to Durban, Pietermaritzburg, Empangeni, Vereeniging, Vryheid, Ladysmith, Qwaqwa, Newcastle, and Johannesburg no passengers may be picked up enroute from leaving the magisterial of Escourt until reaching the destination rank.
- 3. On the return trip to Dundee, no passengers may be set down until reaching the Magisterial District of Escourt.
- 4. Entry or ranking on private property is not permitted without the written permission of the landlord, a copy of which must be supplied to the Board before uplifting the operating licence
- Without having entered into an agreement with the other operators on a common route, as contemplated by Section 88
 - (2) (b) of Act 22 of 2000, picking up or setting down of passengers on such route is not permitted. A copy of such agreement must be supplied to the Board.
- At ranks, whether on-street or off-street, only the taxis that can be accommodated in the demarcated area may occupy the rank, excess vehicles must hold elsewhere at designated holding arrears.
- 7. Rank permits or letters of authority must be produced when uplifting, in respect of all ranks in Municipal arrears, in particular major towns and cities and in particular in respect of inter-provincial destinations.
- 8. The vehicle must be covered by motor vehicle insurance as well as personal liability insurance.
- 9. The allocation of any route or portion of he route is subject to the condition that has been approved and allocated in good faith and such route will be invalid should it transpire that the route or portion thereof will, or has caused conflict due to it having been approved based on incorrect or false information supplied to the Board, or as a result of an error. In such instance the operating licence must bereturned to the Board for correction.



LGKZNG26-2018-OCT

REGION: ALL

1) Application Number: APP0104034

 Applicant: AK ZUMA ID NO. 7408170925083

Association: MAFAKATHINI HAZA MGWAGWA TAXI

ASSOC.

5) Existing Licence Holder: BS ZUMA

ID NO. 4612135189080

2) Gazette Number: LGKZNG26-2018-OCT

4) Applicant Address: P.O. BOX 8498 MERRIVALE 3291

6) Existing Licence Holder Address:

P.O. BOX 8498 MERRIVALE, HOWICK KWAZULU-NATAL KWA-ZULU NATAL 3291

329

7) Type of application: RENEWAL AND DECEASED

TRANSFER

9) Vehicle Type: MINIBUS

11) Region: UMGUNGUNDLOVU

8) Operating Licence Number:

LGKZN0403000911

10) 1 X 15 (SEATED) + 0 (STANDING)

12.1 HOWICK TO DURBAN.

INBOUND.

FROM SOMME STREET RANK- BEII TO HAVARD (KPH0003) TO DURBAN.

SOMMEBELL, MAIN ZEEBERBERG N3.

OUTBOUND.

FROM DURBAN TO SOMME STREET RANK BELL TO HAWARD (KPH0003).

DISPUTES AGAINST MAKATHINI RANK ASSOCIATION NONE.

12.2 MAFAKATHINI - HOWICK INBOUND: FROM: MAFAKATHINI - MKHIZE - D1122/D1133 (KPV0005) TO SOMME

STRETT RANKBELL TO HARVARD (KPH 0003).

12.3 MGWAGWA-HOWICK

INBOUND FROM: MGWAGWA-SILINTO P390-P402(KPV0014)TO (DESTINATION):SOMME STREET RANK-BELL TO HARVARD (KPH003)ROUT P390,D1129(TO DULELA-KPV0021),RETURN D1129,P390, KWASHIFU (KPH0069),P390,CHRIS HANI,MR135, R103MAIN, MORLING, SOMME.

OUTBOUND FROM: SOMME STREET RANK-BELL TO HARVARD (KPH0003)TO MGWAGWA-SILINTO P390-P402 (KPV0014)ROUTE SOMME .BELL MAIN,R103,MR135,CHRIS HANI, P390, KWASHIFU(KPH0069), P390, D1129 (TO DULELA-KPV0021), RETURN D1129,P390.

12.4 MGWAGWA - PIETERMARITZBURG

INBOUND: FROM (ORIGINAL): MGWAGWA SILINTO P390- P402 (KPV0014) TO (DESTINATION): HOSSEN HAFFEJJE (BERG) STRRANK NO.3 PATON TP JAMES (KPC0026) ROUTE: P390,D1129 (TO DULELA KPV0021), RETURN D1129 P390,KWASHIFU (KPH0069), P390, CHRIS HANI, MR135, R103, ZEEDERBER, N3, TOWN BUSH, CHATTERTON BOSHOFF, LANGALIBALELE, RITIEF, HOSSEN HAFFEJEE (BERG)OUTBOUND: FROM (ORIGINAL): HOSSEN HAFFEJJEE (BERG) STR RANK NO.3-PATON TO JAMES (KPC0026) TO (DESTINATION): MGWAGWA-SILINTO P390-P402(KPV0014)ROUTE: HOSSEN HAFFEJJEE (BERG) STR MASUKWANA (EAST), CHURCH, GREYTOWN. N3, ZEEDERBERG, R103, MR135, CHRIS HANI, KP390 KWASHIFU (KPH0069), P390, D1129 (TO DULELA-KPV0021), RETURN D1129, P390 ALTERATE ROUTINGS INBOUND: A: P390,D1129 (TO DULELA-KPV0021),

RETURN D1139, P390 KWASHIFU (KPH0069), P390, CHRIS HANI, MR139, R103, ZEEDERBERG, N3, CEDARA INTERCHANGE, N3, HILTON COLLEGE INTERCHANGE, N3, TOWN BUSH, CHATTERTON, BOSHOFF, LANGALIBALELE, RITIEF, HOSSEN HAFFEJJEE (BERG)



LGKZNG26-2018-OCT

REGION: ALL

12.5 5. MAFAKATHINI - PIETERMARITZBURG INBOUND.

FROM MAFAKATINI - MKHIZE - D0033 (KPV0005) HOSSEN HAFEEJJEE (BERG) STR RANK NO.3 PATON TO (KPC0026) ROUTE :D1133, P402 (TO EMALANGENI-KPV0076), P402, D1140 (TO KHOBONGO-KPV0010).

RETURN.

D11339 VIA PHENDUKA (D1133, UNNAMED RD MR135, MR135, ZEEDERBERG, N3, TOWN BUSH CHATTERTON BOSHOFF, LANGALIBALELE, RITIEF, HOOSEN HAFFEJJEE.

OUTBOUND.

FROM HOOSEN HAFFEJJEE MASUKWANA (EAST) CHURCH, GREYTOWN, N3, ZEEDERBERG, R103 MR135, UNNAMED RD OUTBOUND A D1129 (TO DULELA KPV0021).

RETURN.

D1129 P390 ROUTE: D1133, (TO EMALANGENI-KPV0076).

RETURN.

P402, D1140, (TO KHOBONGO- KPV0010) RETURN D1140, D1133 (VIA PHENDUKA- KPV008) D1133, UNNAMED RD MR135, R103 MAIN MORLING, SOMME.

OUTBOUND.

FROM SOMME STR RANK-BELL TO HARVARD (KPV0003) TO MAFAKATHINI - MKHIZE - D11333 (KPV0005).

ALTERNATE ROUTINGS INBOUND.

A. D1133, P403, (TO EMALANGENI-KPV0076) RETURN P403 (TO KHOBONGO-KPV0010), RETURN D1140,D1133, MAIN, MORLING, SOMME.

RESTRICTION SPECIAL CONDITION DISPUTES AGAINST MAFAKATHINI TAXI ASSOCIATION.



LGKZNG26-2018-OCT

REGION: ALL

| | Province of Kwazulu-Natar | | REGION: ALL | | | |
|------|---|--|---|--|--|--|
| 1) | Application Number: APP0104052 | 2) | Gazette Number: LGKZNG26-2018-OCT | | | |
| 3) | Applicant: AB MAZEKA ID NO. 6609185609080 Association: CITY SERVICE TAXI ASSOCIATION | 4) | Applicant Address: 342 CRONS ROAD ORIBI VILLAGE PIETERMARITZBURG 3201 | | | |
| 5) | Existing Licence Holder: NOT APPLICABLE ID NO. NOT APPLICABLE | 6) | Existing Licence Holder Address: NOT APPLICABLE | | | |
| 7) | Type of application: NEW OPERATING LICENCE | 8) | Operating Licence Number: NOTAVAILABLE | | | |
| 9) | Vehicle Type: MINIBUS | 10) | 1 X 15 (SEATED) + 0 (STANDING) | | | |
| 11) | Region: UMGUNGUNDLOVU | | | | | |
| 12.1 | 1 CLARENDON INBOUND (FORWARD). | CLARENDON INBOUND (FORWARD). | | | | |
| | TAUNTON, ROBERTS, CHAPLR, BERG, RETIEF, F CITY TERMINAL-BUS/TAXI SERVICE. | FROM VILLERS DRIVE-WYKEHAM COLLEGIATE SCHOOL VIA VILLERS, ROBERTS, KITCHENER, TAUNTON, ROBERTS, CHAPLR, BERG, RETIEF, PIETERMARITZ, BOSHOFF, CHURCH, OLD MARKET. TO CITY TERMINAL-BUS/TAXI SERVICE. | | | | |
| | OUTBOUND. | OUTBOUND. | | | | |
| | FROM CITY TERMINAL-BUS/TAXI SERVICE (KPC0003) VIA: COMMERCIAL, LONGMARKET, OLD MARKET, CHURCH, OTTO, PIETERMARITZ, CHAPLE, ROBERTS, VILLERS TO VILLERS DRIVE-WYKEHAM COLLEGIATE SCHOOL | | | | | |
| 12.2 | INBOUND :FROM HOWICK ROAD-ATHLONE SCHOOL (KPR0153) VIA: OL HOWICK, LINK, DUINCAN, MCKENZIE, MONTGOMERY, HENDERSON, HOWICK, VICTORIA, RETIEF, PIETERMARITZ, BOSHOFF, CHURCH, OLD MARKET. TO (DESTINATION): CITY TERMINAL-BUS/TAXI SERVICE (KPC0003). | | | | | |
| | OLD MARKET, CHURCH, OTTO, PIETERMARITZ, (| OTUBOUND: FROM CITY TERMINAL-BUS/TAXI SERVICE (KPC0003) VIA: COMMERCIAL, LONGMARKET, OLD MARKET, CHURCH, OTTO, PIETERMARITZ, COMMERCIAL, HOWICK, WEMBLEY TERRACE, TAUNTON, HOWICK TO (DESTINATION): HOWICK ROAD, ATHLONE SCHOOL (KPR0153). | | | | |
| 12.3 | INBOUND: FROM ORIBI ROAD TERMINUS-OPPOSITE ORIBI VALLEY (KPR0109) VIA: ORIBI, LONG, BUCKLEY, BOWKER, ORIBI, KING EDWARD, DURBAN, COMMERCIAL, LONGMARKET, RETIEF, PIETERMARITZ, BISHOFF, CHURCH, OLD MARKET. | | | | | |

OUTBOUND: FROM CITY TERMINAL-BUS/TAXI SERVICE (KPC0003)VIA: COMMERCIAL, DURBAN, KING EDWARD, ORIBITO TO ORIBI ROAD TERMINUS-OPPOSITE ORIBI VILLAGE (KPR0109).



LGKZNG26-2018-OCT

REGION: ALL

| | | | 1 Tovince of Rwazulu-Ivatal | | | REGION: ALL |
|------|---|--|-----------------------------|--|--|--|
| 1) | Ар | plication N | umber: APP0104055 | | 2) | Gazette Number: LGKZNG26-2018-OCT |
| 3) | ΙĎ | plicant: PC NO. 530214 sociation: | | OCIATION | 4) | Applicant Address: P.O BOX 93 LOUWSBURG 3150 |
| 5) | Existing Licence Holder: NOT APPLICABLE ID NO. NOT APPLICABLE | | 6) | Existing Licence Holder Address: NOT APPLICABLE | | |
| 7) | Ту | Type of application: NEW OPERATING LICENCE | | 8) | Operating Licence Number: NOTAVAILABLE | |
| 9) | Ve | hicle Type: | MINIBUS | | 10) | 1 X 15 (SEATED) + 0 (STANDING) |
| 11) | Re | gion: ZULU | JLAND | | | |
| 12.1 | | FROM LOUSBURG TAXI RANK TO NONGOMASTARTING POINT LOUSBURG TAXI RANK TURN LEFT TO R69 PICKING UP LOWI TO P293 PASS MAKWABI DROPPING AND PICKING UP AT THOLAKELE TO DLOMODLOMO DROPPING AND PICKING UP AT NGOMANE LEFT TO NONGOMA TAXI RANK AND BACK THE SAME ROUTE. | | | | |
| 12.2 | | FROM LOUSBURG TAXI RANK TURN RIGHT TO R69 LEFT INTO UNNAMED ROAD TO KWAMBHELE PICKING UP PASSENGERS BACK TO LOUSBURG TAXI RANK. | | | | |
| 12.3 | | LOUSBURG TAXI RANK RIGHT TO R69,PROCEEDING TO ITHALA HOTEL BACK TO LOUSBURG TAXI RANK. | | | | |
| 12.4 | | LOUSBURG TAXI RANK RIGHT INTO R69, RIGHT INTO MADAKA AND BACK THE SAME ROUTE. | | | | |
| 12.5 | | FROM LOUSBURG TAXI RANK RIGHT INTO R69 LEFT D579 AND RIGHT TO SGUBUDU AND BACK THE SAME WAY TO LOUSBURG TAXI RANK. | | | | |
| 12.6 | | FROM LOUSBURG TAXI RANK TO PONGOLA TAXI RANKSTARTING POINT LOUSBURG TAXI RANK TURN RIGHT INTO R69 PROCEED TO LWI DROPPING AND PICKING UP AT LINDELANI, PROCEED TO NYALIZA, DROPPING AND PICKING UP ALONG SDAKENI TURN LEFT INTO R66, TURN LEFT INTO P678, AND PROCEED DIRECT TO PONGOLO TAXI RANK. | | | | |
| 12.7 | | RIGHT TO | R69 PROCEED ALONG THE SA | ME ROAD F | PICKIN | STARTING POINT LOUSBURG TAXI RANK TUR NG UP AT NHLANGWINI SCHOOL PROCEED TO IP AGAIN AT GOBENI OFF LOADING AND |

PICKING UP AT CORONATION PROCEEDING TO NKONGOLWANE CONTINUE ALONG THE SAME ROUTE, TURN RIGHT TO STRETCH CRESCENT PASS VRYHEID STATION JOINING CHURCH STREET, TURN

RIGHT INTO PLAZA TAXI RANK AND BACK WITH PASSENGERS ALONG THE SAME ROUTE.



LGKZNG26-2018-OCT

REGION: ALL

1) Application Number: APP0104097

3) Applicant: ME NZAMA ID NO. 7210135502084

Association: FREDVILLE TAXI OWNERS ASSOCIATION

5) Existing Licence Holder: NOT APPLICABLE

ID NO. NOT APPLICABLE

2) Gazette Number: LGKZNG26-2018-OCT

4) Applicant Address: 4 FERN RD

AMANZIMTOTI, ATHLONE PARK

KWA ZULU NATAL

3670

6) Existing Licence Holder Address:

NOT APPLICABLE

7) Type of application: NEW OPERATING LICENCE 8) Operating Licence Number: NOTAVAILABLE

9) Vehicle Type: MINIBUS 10) 1 X 15 (SEATED) + 0 (STANDING)

11) Region: DURBAN WEST

12.1 CONDITIONS:

1.PASSENGERS MAY BE PICKED UP AND/OR SET DOWN ONLY AT DESIGNATED TAXI RANK OR TAXI STOP, WHICH SHALL EXCLUDE BUS STOPS.

2.ON THE INBOUND TRIP TO DURBAN, PINETOWN AND PIETERMARITZBURG NO PASSENGERS MAY BE PICKED UP END ROUTE FROM ENTERING THE N3 OR M13, UNTIL REACHING THE DESTINATION TAXI RANK.

3.ON THE RETURN TRIP TO FREDVILLE, NO PASSENGERS MAY BE SET DOWN UNTIL LEAVING THE N3 OR M13

4.ENTRY OR RANKING ON PRIVATE PROPERTY IS NOT PERMITTED WITHOUT WRITTEN PERMISSION OF THE LANDLORD, A COPY OF WHICH MUST BE SUPPLIED TO THE BOARD.

5.WITHOUT HAVING ENTERED INTO AN AGREEMENT WITH OTHER OPERATORS ON A COMMON ROUTE, AS CONTEMPLATED BY SECTION 88(2)(B) OF ACT 22 OF 2000, THE PICKING UP OR SETTING DOWN OF PASSENGERS ON SUCH ROUTE IS NOT PERMITTED. A COPY OF SUCH AGREEMENT MUST BE SUPPLIED TO THE BOARD.

6.AT RANKS, WHETHER ON – STREET OR OFF – STREET, ONLY THE TAXIS THAT CAN BE ACCOMODATED IN THE DEMARCATED AREA MAY OCCUPY THE RANK, EXCESS VEHICLES MUST HOLD ELSEWHERE AT DESIGNATED HOLDING AREAS.

7.RANK PERMITS OR LETTERS OF AUTHORITY MUST BE PRODUCED IN RESPECT OF ALL RANKS IN MUNICIPAL AREAS, IN PARTICULAR MAJOR TOWNS AND CITIES SUCH AS PINETOWN, PIETERMARITZBURG AND DURBAN.

8.THE ALLOCATION OF ANY ROUTE OR PORTION OF A ROUTE IS SUBJECT TO THE CONDITION THAT IT HAS BEEN APPROVED AND ALLOCATED IN GOOD FAITH AND THAT SUCH ROUTE WILL BE INVALID SHOULD IT TRANSPIRE THAT THE ROUTE OR PORTION THEREOF WILL, OR HAS CAUSED CONFLICT DUE TO IT HAVING BEEN APPROVED BASED ON INCORRECT OR FALSE INFORMATION SUPPLIED TO THE BOARD OR AS A RESULT OF AN ERROR. IN SUCH INSTANCE THE OPERATING LICENCE MUST BE RETURNED TO THE BOARD FOR CORRECTION.

9.PICKING UP OR SETTING DOWN OF PASSENGERS ON THE N3 AND / OR NEAR THE PAVILLION SHOPPING CENTRE IS SPECIFICALLY FORBIDDEN.

10.THE VEHICLE MUST BE COVERED BY MOTOR VEHICLE INSURANCE AS WELL AS PERSONAL LIABILITY INSURANCE

- 12.2 FROM FREDVILLE TAXI ASSOCIATION TO POINTS WITHIN PROVINCE OF KZN ONLY. NO PICKING UP OR SETTING DOWN OF PASSENGERS EN ROUTE.
- 12.3 FREDVILLE INCHANGA TO DURBAN FROM FREDVILLE TAXI RANK, TURN RIGHT INTO P1-3, TURN LEFT INTO P 245 LEFT INTO N3 AND PROCEED ALONG N3 TOWARDS DURBAN, PASS MARIANHILL TOLL PLAZA, LEFT INTO BEREA ROAD NORTH, DROPPING PASSENGERS, BECOMING OLD DUTCH ROAD, RIGHT INTO MARKET ROAD RIGHT INTO SERVICE ROAD BEHIND ENGLISH MARKET, JOIN UNIVERSITY AVENUE, RIGHT INTO LANCERS ROAD, LEFT INTO WILLS ROAD AND RANK AT APPROVED RANKS FOR WHICH RANK PERMITS HAVE BEEN ISSUED (500/289, 600/609) AND RETURN FROM WILLS ROAD, LEFT INTO LANCERS ROAD, LEFT INTO WARWICK AVENUE, LEFT INTO CANONGATE ROAD, RIGHT TO JOIN N3 AND DRIVE BACK AS PER THE FORWARD ROUTE IN REVERSE.
- 12.4 FROM FREDVILLE TAXI RANK, TURN RIGHT INTO P1-3, TURN LEFT INTO P245, TURN RIGHT INTO P385, PROCEED ALONG P385 TOWARDS HAMMARSDALE, TURN LEFT INTO KELLY ROAD AND RANK OUTSIDE BEE GEE AND RETURN ALONG THE SAME ROUTE TO FREDVILLE IN REVERSE.



FREDVILLE IN REVERSE.

GAZETTE

LGKZNG26-2018-OCT

REGION: ALL

| | 1 TOVINGE OF TANGENIA HARAI | REGION: ALL |
|------|--|---|
| 12.5 | FREDVILLE INCHANGA TO CATO RIDGE ABATTOIR FROM FREDVILLE TAXI RANK TURN RIGHT INTO P1-3/ R103 T DRIVE TOWARD CATO RIDGE ABATTOIR AND RANK AT THE A RETURN ALONG THE SAME ROUTE TO FREDVILLE IN REVER: | BATTOIR, |
| | | |
| 12.6 | FROM FREDVILLE TAXI RANK, TURN RIGHT INTO P1-3 / R103 CATO RIDGE DROPPING PASSENGERS, RIGHT INTO N3, RIGHAROUND AT CAMPERDOWN MAGISTRATE COURT PROCEED TOWARDS PIETERMARITZBURG. FROM THE N3 TURN LEFT IN STREET, RIGHT INTO EAST STREET, LEFT INTO PIETERMARITRIGHT INTO BERG STREET AND PROCEED TO THE TAXI RAN STREET AND RETURN INTO AND ALONG BERG STREET, RIGHGREYTOWN ROAD, RIGHT INTO ON RAMP INTO AND ALONG FOLLOW THE FORWARD ROUTE IN REVERSE TO FREDVILLE. | HT INTO P418, RIGHT INTO P1-3, TURN ALONG P1, REJOIN N3 AT UMLAAS ROAD NTO OLD GREYTOWN ROAD/ CHURCH IZ STREET, RIGHT INTO PINE STREET, K AT CORNER OF BERG AND RETIEF HT INTO EAST STREET, LEFT INTO OLD THE N3 TOWARDS CAMPERDOWN AND |
| 12.7 | 4. FREDVILLE INCHANGA TO HILLCREST 4.1.FROM FREDVILLE TAXI RANK, TURN RIGHT INTO P1-3M, L M13, LEFT INTO KASSIER ROAD DROPPING PASSENGERS, RI TOWARDS HILLCREST, LEFT INTO INANDA ROAD (M33), RIGH RETURN ALONG THE SAME ROUTE TO FREDVILLE IN REVER: 4.2 FROM FREDVILLE TAXI RANK, TURN LEFT INTO P1-3 PROCHILLCREST PASS DRUMMOND, BOTHA'S HILL DROPPING PASRIGHT INTO HILLCREST TAXI RANK AND RETURN ALONG THE REVERSE. | IGHT INTO OLD MAIN ROAD (R103) IT INTO HILLCREST TAXI RANK AND SE. CEED ALONG P1-3/ R103 TOWARDS SSENGERS LEFT INTO INANDA ROAD, |
| 12.8 | FROM FREDVILLE INCHANGA TO PINETOWN FROM FREDVILL TURN LEFT INTO P245, LEFT INTO N3, LEFT INTO M13, PASS I KLOOF DROPPING PASSENGERS PASS FIELDS HILL LEFT INT ANDERSON ROAD INTO ANDERSON ROAD TAXI RANK AND R | EMBERTON GILLITS, MAYTIME STORES, FO OLD MAIN ROAD, RIGHT INTO |



LGKZNG27-2018-OCT

REGION: ALL

1) Application Number: APP0041267

 Applicant: MJ MFEKA ID NO. 6505025447089

Association: PINETOWN TAXI OWNERS ASSOC.(HILL

STREET)

7)

5) Existing Licence Holder: NOT APPLICABLE

Type of application: NEW OPERATING LICENCE

ID NO. NOT APPLICABLE

.....

9) Vehicle Type: MINIBUS TAXI

11) Region: DURBAN WEST

2) Gazette Number: LGKZNG27-2018-OCT

4) Applicant Address: P O BOX 40 GILLITS KWAZULU NATAL

3610

6) Existing Licence Holder Address: NOT APPLICABLE

8) Operating Licence Number: 1363192

10) 1 X 9-16 (SEATED) + 0 (STANDING)

- **12.1** PINETOWN TO MPUMALANGA T/SHIP.
 - 1.1. FROM PINETOWN HILL STREET TAXI RANK TURN RIGHT HILL STREET THEN JOINING ANDERSON ROAD TURN LEFT AT THE ROBOT INTO OLD MAIN RD, RIGHT INTO M13 PROCEED TO KLOOF TAXI STOP-DROPPING -TO GILLITS TAXI STOP DROPPING AND PICKING UP PASSENGERS TO EMBERTON TAXI STOP DROPPING AND PICKING UP PASSENGERS JOIN N3-TO CLIFFDALE TAXI STOP DROPPING AND PICKING UP PASSENGERS -ON THE N3 AT THE HAMMARSDALE INTERCHANGE TURN LEFT INTO P385 PASS WALLERS GARAGE TAXI STOP DROPPING AND PICKING UP PASSENGERS-HAMMARSDALE (WEBBER) TAXI STOP DROPPING AND PICKING UP PASSENGERS-HAMMARSDALE (WEBBER) TAXI STOP DROPPING AND PICKING UP PASSENGERS-TO UNIT 3 (C) TAXI STOP DROPPING AND PICKING UP PASSENGERS-TO UNIT 3 (C) TAXI STOP DROPPING AND PICKING UP PASSENGERS-TO UNIT 3 (P) PASSENGERS-UNIT 1 (A), BACK TO MPUMALANGA TAXI RANK DROPPING AND PICKING UP PASSENGERS AND RETURN TO PINETOWN TAXI RANK ALONG THE SAME ROUTE.

NB : ROUTE TO BE OPERATED STRICTLY IN ACCORDANCE WITH AGREEMENT WITH MPUMALANGA TAXI ASSOCIATION – LIMITED TO 37 VEHICLES PER DAY.

1.2 PINETOWN TAXI RANK TO HAMMARSDALE INDUSTRIAL AREA.

FROM PINETOWN HILL STREET TAXI RANK, RIGHT HILL STREET THEN JOINING ANDERSON ROAD TURN LEFT INTO OLD MAIN RD PROCEED AND TURN RIGHT INTO M13 PASS KLOOF, DROOPING AND PICKING UP PASSENGERS, TO MAYTIME, DROPPING AND PICKING UP PASSENGERS, TO GILLITS DROPPING AND PICKING UP PASSENGERS, TO EMBERTON DROPPING AND PICKING UP PASSENGERS, TO POLO PONY DROPPING AND PICKING UP PASSENGERS, AND RETURN TO N3 AND PROCEED TO HAMMARSDALE INTERCHANGE, LEFT INTO P385 DROPPING AND PICKING UP PASSENGERS, TURN LEFT TOWARDS HAMMARSDALE INDUSTRIAL AREA, DROPPING AND PICKING UP PASSENGERS, TURN LEFT TOWARDS HAMMARSDALE SHOPPING AND PICKING UP PASSENGERS, TURN RIGHT TO HAMMARSDALE SHOPPING CENTRE DROPPING AND PICKING UP PASSENGERS, TURN RIGHT TO UMLABA VILLAGE, DROPPING AND PICKING UP PASSENGERS, TURN RIGHT TO UMLABA VILLAGE, DROPPING AND PICKING UP PASSENGERS, RETURN BACK TO PINETOWN ALONG THE SAME ROUTE DROPPING AND PICKING UP PASSENGERS AND RETURN ALONG THE SAME ROUTE IN REVERSE.

NB : ROUTE TO BE OPERATED STRICTLY IN ACCORDANCE WITH AGREEMENT WITH MPUMALANGA TAXI ASSOCIATION – LIMITED TO 37 VEHICLES PER DAY.



LGKZNG27-2018-OCT

REGION: ALL

Application Number: APP0094885

3) **Applicant: MS MAPHUMULO** ID NO. 4610185210087

Association: DURBAN-VERULAM TAXI ASSOCIATION

Existing Licence Holder: NOT APPLICABLE

ID NO. NOT APPLICABLE

2) Gazette Number: LGKZNG27-2018-OCT

4) **Applicant Address:** 105 HIGHLANDS ROAD **DURBAN NORTH KWA-ZULU NATAL** 4051

Existing Licence Holder Address:

NOT APPLICABLE

7) Type of application: NEW OPERATING LICENCE 8) **Operating Licence Number: NOTAVAILABLE**

Vehicle Type: MINIBUS 10) 1 X 22 (SEATED) + 0 (STANDING)

11) Region: GREATER NORTH

12.1 FROM TAXI RANK 55 IN BROOK STREET, RIGHT INTO RUSSELL STREET, RIGHT INTO ALICE STREET BECOMING OLD FORT ROAD, LEFT INTO STANGER STREET BECOMING M4, LEFT ON M43 / WATSON HIGHWAY, LEFT INTO R102, RIGHT INTO MARKET LANE INTO TONGAAT TAXI RANK AND RETURN TO R102 AND PROCEED TO STANGER OR VERULAM TAXI RANK AND RETURN TO DURBAN.

12.2 FROM RANKS 55 IN BROOK STREET, RIGHT INTO RUSSELL STREET, RIGHT INTO ALICE STREET BECOMING OLD FORT ROAD, LEFT INTO STANGER STREET BECOMING NORTHERN FREEWAY M4 PROCEEDING TO LEO BOYD HIGHWAY, BECOMING P398, LEFT P445, RIGHT N2, R74, LEFT INTO KING GEORGE ROAD, LEFT INTO BALCOM STREET INTO STANGER TAXI RANK, AND RETURN ALONG THE SAME ROUTE IN REVERSE.

FROM RANK 55 IN BROOK STREET, RIGHT INTO RUSSELL STREET, LEFT INTO LEOPOLD STREET BECOMING CANONGATE ROAD, RIGHT TO JOIN N3 TO SPAGHETTI JUNCTION, TAKE N2 NORTH, LEFT ON R74 PROCEED SAME AS IN 1A TO BALCOM STREET TAXI RANK, STANGER AND RETURN.

FROM TAXI RANK IN BALCOM STREET (STANGER) RIGHT INTO R74, ON RAMP N2 SOUTH, LEFT N3, LEFT OLD DUTCH ROAD, BECOMING ALICE STREET, RIGHT INTO GREY STREET, RIGHT INTO PRINCE EDWARD STREET, LEFT INTO BROOK STREET TAXI RANK 55.

FROM RANK 62 IN PRINCE EDWARD STREET, ALONG PRINCE EDWARD STREET, LEFT INTO FIELD 12.3 STREET, RIGHT INTO OLD FORT ROAD, LEFT INTO M4, LEFT OFF RAMP ON M41 PROCEED TO R102. RIGHT INTO WICK STREET, LEFT INTO IRELAND STREET TAXI RANK AND RETURN ALONG THE SAME ROUTE AS PER C BELOW.

AI TERNATIVE

SAME ROUTE AS SET OUT IN 3A, ALONG M4, LEFT ON M27 / UMDLOTI LINK ROAD, PROCEED TO IRELAND STREET TAXI RANK AND RETURN ALONG THE SAME ROUTE IN REVERSE.

FROM TAXI RANK IN IRELAND STREET, ALONG IRELAND STREET, RIGHT INTO WICK STREET, LEFT INTO R102 BECOMING M41, RIGHT INTO M4 STANGER STREET, PRINCE ALFRED STREET RIGHT INTO ORDNANCE ROAD, BECOMING LEOPOLD STREET, LEFT INTO GREY STREET, RIGHT INTO PRINCE EDWARD STREET INTO TAXI RANK 62.



LGKZNG27-2018-OCT

REGION: ALL

1) Application Number: APP0095795

Applicant: MM GWAMANDA
 ID NO. 7812205475081

Association: UMLAZI NORTH TAXI OWNERS

ASSOCIATION

2) Gazette Number: LGKZNG27-2018-OCT

4) Applicant Address:
A1003 UMLAZI T/SHIP
UMLAZI
DURBAN
KWA-ZULU NATAL

403

5) Existing Licence Holder: NOT APPLICABLE

ID NO. NOT APPLICABLE

6) Existing Licence Holder Address:

NOT APPLICABLE

7) Type of application: NEW OPERATING LICENCE

8) Operating Licence Number: NOTAVAILABLE

9) Vehicle Type: MINIBUS

11) Region: NINGIZMU 2

10) 1 X 15 (SEATED) + 0 (STANDING)

- 12.1 FROM APPROVED TAXI RANK UMLAZI STATION NORTH SIDE ALONG SOKESIMBONE ROAD, TURN LEFT INTO KING DINGANE LEFT INTO SIBUSISO MDAKANE ROAD BECOMING ROAD R1902, PICK AND 'DROP, TURN LEFT INTO PRINCE MCWAYIZENI AND TURN LEFT INTO ISIPINGO OLD MAIN ROAD LEFT TO APPROVED TAXI RANK AT ALEXANDRA ROAD, LEFT INTO CHURCH LANE, TURN RIGHT INTO NWABI ROAD BACK TO ISIPINGO OLD MAIN ROAD AND PROCEED TO UMLAZI TAXI RANK ALONG THE SAME ROUTE IN REVERSE.
- 12.2 FROM APPROVED TAXI RANK UMLAZI STATION NORTH SIDE SOKESIMBONE TURN LEFT KING DINGANE BORABORA TURN AROUND BACK TO KING DINGANE LEFT SIBUSISO MDAKANE ROAD BECOMING ROAD R1902 PICK 'N DROP TURN LEFT MANGOSUTHU HIGHWAY PICK 'N DROP PRINCE MSHIYENI MEMORIAL HOSPITAL TURN LEFT TO R102 UMBILO ROAD, BEREA ROAD AND PROCEED INTO AND ALONG THE WESTERN FREEWAY (N3) TURN LEFT INTO M13 AND TURN LEFT INTO RICHMOND ROAD, TURN RIGHT INTO ALEXANDRA ROAD, CLARK ROAD RIGHT INTO MOSS ROAD RIGHT INTO ALEXANDRA ROAD TO APPROVED TAXI STOP IN SWANFIELD ROAD, WESTMED, AND RETURN ALONG THE SAME ROUTE TO UMLAZI NORTH TAXI RANK IN REVERSE.
- 12.3 FROM APPROVED TAXI RANK UMLAZI STATION NORTH SIDE SOKESIMBONE ROAD TURN LEFT KING DINGANE, BORABORA ROAD TURN AROUND BACK INTO KING DINGANE LEFT INTO SIBUSISO MDAKANE ROAD BECOMING ROAD R1902 PICK 'N DROP, TURN LEFT INTO PRINCE MCWAHYENZI AND TURN LEFT INTO ISIPINGO OLD MAIN ROAD, TURN RIGHT INTO RANA ROAD, TURN RIGHT INTO R102 TURN LEFT INTO PROSPECTION INDUSTRIAL AREA, PICK UP AND SET DOWN AND RETURN TO UMLAZI NORTH TAXI RANK ALONG THE SAME ROUTE IN REVERSE.
- 12.4 FROM APPROVED TAXI RANK UMLAZI STATION NORTH SIDE INTO SOKESIMBONE ROAD LEFT INTO KING DINGANE BORABORA TURN AROUND TO KING DINGANE, LEFT INTO SIBUSISO MDAKANE ROAD R1902 PICK N' DROP LEFT INTO MANGOSUTHU HIGH WAY PICK 'N DROP LEFT INTO PRINCE MSHIYENI MEMORIAL HOSPITAL, BACK TO MANGOSUTHU HIGHWAY, LEFT INTO R102, RIGHT INTO M4, LEFT INTO MOORE ROAD RIGHT INTO WARWICK AVENUE, TURN RIGHT TO WEST STREET DROP PASSENGERS ALONG WEST STREET RIGHT INTO POINT ROAD RIGHT INTO FISHER STREET, RIGHT INTO SHEPSTONE STREET, LEFT INTO PINE STREET, RIGHT INTO FIELD STREET, LEFT INTO QUEEN STREET TAXI RANK AND PROCEED TO QUEEN STREET RANK.

OR

FROM QUEEN STREET, RIGHT INTO RUSSELL STREET, LEFT INTO LEOPOLD STREET, LEFT INTO MARKET ROAD, INTO THE SERVICE ROAD BEHIND THE ENGLISH MARKET, AND PROCEED TO THE TAXI RANK.

RETURN

FROM QUEEN STREET TAXI RANK, RIGHT INTO RUSSELL STREET, LEFT INTO LEOPOLD STREET, LEFT INTO MARKET ROAD, INTO WILLIAMS ROAD, LEFT INTO MOORE ROAD, INTO INKOSI ALBERT LUTHULI FREEWAY (M4), AND PROCEED TO UMLAZI ALONG THE FORWARD ROUTE IN REVERSE.

FROM WARWICK AVENUE TAXI RANK, LEFT INTO WEST STREET, RIGHT INTO WILLIAMS ROAD, LEFT INTO MOORE ROAD, INTO INKOSI ALBERT LUTHULI FREEWAY (M4), AND PROCEED TO UMLAZI ALONG THE FORWARD ROUTE IN REVERSE NB:NO PICKING UP OF PASSENGERS IN THE CBD ON THE INWARD JOURNEY AND NO DROPPING OFF ON THE OUTWARD JOURNEY.



LGKZNG27-2018-OCT

REGION: ALL

12.5 FROM APPROVED TAXI RANK UMLAZI STATION NORTH SIDE SOKESIMBONE ROAD, LEFT INTO KING DINGANE, BORABORA TURN TO KING DINGANE INTO SIBUSISO MDAKANE ROAD BECOMING ROAD R1902, PICK 'N DROP, JOINING SOUTH COAST ROAD, EDWIN SWALES VC DRIVE, M7 RIGHT INTO SARNIA ROAD PASS ROSSBURGH, RIGHT TURN UMBILO ROAD RIGHT TURN GALE STREET TURN RIGHT INTO DALTON ROAD TO APPROVED TAXI STOP IN DALTON ROAD.

RETURN.

FROM DALTON ROAD, TURN RIGHT INTO WILLIAMS ROAD, INTO SYDNEY ROAD, INTO SARNIA, UMBILO ROAD, INTO EDWIN SWALES VC DRIVE (M7), RIGHT INTO SOUTH COAST ROAD, INTO MANGOSUTHU HIGHWAY (M30), RIGHT INTO ROAD 1902 INTO SIBUSISO MDAKANE AND PROCEED AS PER FORWARD ROUTE IN REVERSE TO UMLAZI TAXI RANK AT UMLAZI STATION NORTH SIDE.



LGKZNG27-2018-OCT

| | Transport Province of Kong Zules Notes | | ОСТ | | |
|------|--|--|--|--|--|
| | Province of KwaZulu-Natal | | REGION: ALL | | |
| 1) | Application Number: APP0096784 | 2) | Gazette Number: LGKZNG27-2018-OCT | | |
| 3) | Applicant: RB DINDI ID NO. 7012205827080 Association: GINGINDLOVU TAXI ASSOCIATION | 4) | Applicant Address: P O BOX 600 GINGINDLOVU | | |
| 5) | Existing Licence Holder: NOT APPLICABLE ID NO. NOT APPLICABLE | | 3800 Existing Licence Holder Address: NOT APPLICABLE | | |
| 7) | Type of application: NEW OPERATING LICENCE | | Operating Licence Number: NOTAVAILABLE | | |
| 9) | Vehicle Type: MINIBUS | 10) | 1 X 15 (SEATED) + 0 (STANDING) | | |
| 11) | Region: UTHUNGULU | | | | |
| 12.1 | GINGINDLOVU TAXI RANK TO DURBAN LONGTAXI RANK FROM GINGINDLOVU TAXI RANK, TAKE RIGHT TO R102 PROCEED UNTIL SIBIYA, M4 TAKE M41 GATEWAY, TURN LEFT, REACH M25 INANDA R102 NORTH COAST, N3 DURBAN, TURN LEFT REACH DURBAN CITY TAKE M4 REACH TAKE LEFT, ALBERT STREET, PROCEED REACH R102 MNGENI ROAD, KOLLING STREET, TURN LEFT, TAKE R102, TURN RIGHT TO FIRST AVENUE, LOAD, TAKE RIGHT ARGLE ROAD, READ ROAD, M17, M4 NORTH COAST BEACHES N3, LEOPOLD STREET, TURN RIGHT WARWICK AVEUNUE, BEREA MARKET, PROCEED UNTIL YOU REACH DURBAN STATION DIRECT AND RETURN. | | | | |
| 12.2 | FROM GINGINDLOVU TAXI RANK, TAKE LEFT R1 BUSINESS CENTRE OSBORN ROAD, TURN LEF1 | | | | |
| 12.3 | GINGINDLOVU TO STANGER: FROM GINGINDLOVU TAXI RANK R102, TAKE RIGHT OFF RAMP PROCEED TUGELA MOUTH, MANDINI 25, TURN LEFT, TURN RIGHT, R102, CROSS TUGELA RIVER, TAKE GREYTOWN ROAD R74, TAKE RIGHT, REACH KING SHAKA ROAD, TURN LEFT REACH STANGER TAXI RANK, OFF LOAD AND LOAD THE PASSENGERS DIRECT AND RETURN ALONG THE SAME ROUTE. | | | | |
| 12.4 | FROM GINGINDLOVU TAXI RANK TURN RIGHT T AMATIKULU SUBURBS REACH THE CROSSING | GINGINDLOVU TO SALVESHE FROM GINGINDLOVU TAXI RANK TURN RIGHT TO R102 PROCEED TURN RIGHT PROCEED TO AMATIKULU SUBURBS REACH THE CROSSING TURN RIGHT TO D134 TO SALVESHE OFF LOAD AND LOAD THE PASSENGERS DIRECT AND RETURN ALONG THE SAME ROUTE. | | | |
| 12.5 | GINGINDLOVU TO EMHLUBULWENI FROM GINGINDLOVU TAXI RANK TURN RIGHT R102 PROCEED TO AMATIKULU BRIDGE TURN LEFT REACH P23 GO UP STRAIGHT REACH KWAMHLONGO STOP TURN LEFT REACH O719 PROCEED REACH A2539 TO EMHLUBULWENI OFF LOAD THE PASSENGERS DIRECT AND RETURN ALONG THE SAME ROUTE. | | | | |
| 12.6 | GINGINDLOVU TO DOKODWENI NQUTSHININGULULE MBIZIBELWE FROM GINGINDLOVU TAXI RANK MAIN STREET TURN LEFT TO R102 REACH THE STOP STREET TURN RIGHT ROAD R66 PROCEED TO DOKODWENI TOLL PLAZA OFF LOAD AND LOAD PASSENGERS DIRECT AND RETURN ALONG THE SAME ROUTE. | | | | |
| 12.7 | FROM GINGINDLOVU TAXI RANK TAKE RIGHT R UNTIL P224 PROCEED PASS ISITHEBE INDUSTF TAKE RIGHT UNTIL YOU REACH MANDINI SUND PASSENGERS DIRECT AND RETURN ALONG TH | RY PROCE | ED TURN RIGHT TO GCALEKA, PROCEED XI RANK OFF LOAD AND LOAD THE | | |
| 12.8 | GINGINDLOVU TAXI RANK TO MTUNZINI FROM GINGINDLOVU TAXI RANK, TAKE LEFT R1 R102, TURN RIGHT REACH MTUNZINI TAXI RANI RETURN ALONG THE SAME ROUTE. | | | | |
| 12.9 | GINGINDLOVU TAXI RANK TO EMPANGENI FROM GINGINDLOVU TAXI RANK, R102 TAKE LE CROSS UMLALAZI BRIDGE, GO STRAIGHT TO TA OFF LOAD AND LOAD THE PASSENGERS DIREC | AKE R102, | TAKE RIGHT REACH EMPANGENI TAXI RANK | | |



LGKZNG27-2018-OCT

REGION: ALL

| 12.10 | GINGINDLOVU TAXI RANK TO ESHOWE HOSPITAL FROM GINGINDLOVU TAXI RANK, TAKE R102 TURN LEFT R66, PROCEED STRAIGHT AND TAKE KANGELLA STREET BUSINESS CENTRE, OSBORNE ROAD, TURN LEFT REACH ESHOWE HOSPITAL OFF LOAD AND LOAD PASSENGERS DIRECT AND RETURN. |
|-------|---|
| 12.11 | GINGINDLOVU TAXI RANK TO MELMOTH FROM GINGINDLOVU TAXI RANK, TAKE LEFT R102 AND TAKE LEFT R66, GO STRAIGHT AND REACH THE RIGHT, TURN REINHOLD STREET, PIET RETIEF STREET, TAKE RIGHT TO VICTORIA STREET, GO STRAIGHT, REACH MELOMOTH TAXI RANK OFF LOAD AND LOAD THE PASSENGERS DIRECT AND RETURN ALONG THE SAME ROUTE. |
| 12.12 | GINGINDLOVU TAXI RANK TO EMABHOKWENI FROM GINGINDLOVU TAXI RANK, TAKE LEFT TO R102, PROCEED TO STOP STREET, TAKE LEFT TO R66 PROCEED REACH INCINYANE, TURN RIGHT INTO D1656, PROCEED TO EMABHOKWENI OFF LOAD AND LOAD THE PASSENGERS DIRECT AND RETURN ALONG THE SAME ROUTE. |
| 12.13 | GINGINDLOVU TAXI RANK TO ENHLANGENYUKE FROM GINGINDLOVU TAXI RANK, TURN LEFT INTO R102, REACH STOP STREET, TURN LEFT TO R66, REACH T-JUNCTION TURN RIGHT TO R102 PROCEED PASS INYEZANE RIVER MASUNDWINI PROCEED TURN LEFT TO P240 PROCEED REACH D1553 PROCEED UNTIL YOU REACH D1552 TO ENHLANGENYUKE OFFLOAD, AND LOAD THE PASSENGERS DIRECT AND RETURN ALONG THE SAME ROUTE. |
| 12.14 | GINGINDLOVU TO OBANJENI FROM GINGINDLOVU TAXI RANK TURN LEFT TO R102 PROCEED REACH STOP STREET, TURN LEFT TO R66 PROCEED REACH T JUNCTION TURN RIGHT TO R102 PROCEED PASS INYEZANE RIVER PASS AMASUNDWINI PROCEED REACH P240 PROCEED TURN LEFT REACH D1659 TO OBANJENI OFFLOAD AND LOAD THE PASSENGERS DIRECT AND RETURN ALONG THE SAME ROUTE. |

9)



GAZETTE

LGKZNG27-2018-OCT

REGION: ALL

Application Number: APP0097098

3) **Applicant: SD RADEBE ID NO.** 7605115568080

Association: CLARE ESTATE TAXI ASSOCIATION

Existing Licence Holder: NOT APPLICABLE **ID NO. NOT APPLICABLE**

Type of application: NEW OPERATING LICENCE

Vehicle Type: MINIBUS 11) Region: DURBAN CENTRAL 4) Applicant Address:

Gazette Number: LGKZNG27-2018-OCT

149 JACKCASTLE AVENUE **NEWLANDS WEST** 4037

6) **Existing Licence Holder Address:** NOT APPLICABLE

8) **Operating Licence Number: NOTAVAILABLE**

10) 1 X 15 (SEATED) + 0 (STANDING)

RETURN TRIP. 12.1

FROM APPROVED TAXI RANK ETNA LANE, TURN LEFT INTO WARWICK AVENUE, TURN RIGHT INTO ALICE STREET, TURN RIGHT INTO SOLDIERS WAY, TURN RIGHT INTO LEOPOLD STREET INTO CANNONGATE ROAD, RIGHT TO JOIN N3 / WESTERN FREEWAY, FROM THE N3 DRIVE BACKWARDS AS DETAILED IN THE FORWARD TRIP.

2)

RESTRICTIONS CLARE ESTATE TAXI ASSOCIATION.

NO PICKING UP OF PASSENGERS ON THE FORWARD JOURNEY AT THE CORNER OF STANLEY COPLEY DRIVE AND RANDLES DRIVE.

NO PICKING UP OF PASSENGERS ON RETURN JOURNEY AT THE CORNER STANLEY COPLEY DRIVE AND RANDLES ROAD.

12.2 CLARE ROAD TO DURBAN.

1.1. FROM APPROVED TAXI RANK ON CLARE ROAD WHICH BECOMES RANDLES ROAD, LEFT INTO WESTERN FREEWAY, TURN LEFT INTO BEREA ROAD NORTH AND INTO OLD DUTCH ROAD, TO ALICE STREET, SOLDIERS WAY, LEFT INTO PINE STREET, RIGHT INTO ALBERT STREET, RIGHT INTO PRINCE EDWARD, LEFT INTO FIELD STREET, TURN LEFT INTO LEOPOLD STREET, TURN RIGHT INTO WARWICK AVENUE, TURN LEFT INTO ETNA LANE AND INTO PRINCE EDWARD TAXI RANK.

1.2. FROM APPROVED TAXI RANK ON CLARE ROAD, PROCEED ON CLARE ROAD, TURN LEFT INTO QUARRY ROAD WEST, TURN AROUND AT THE INTERSECTION OF QUARRY ROAD WEST AND SPENCER STREET, TURN RIGHT INTO O'FLAHERTY ROAD BECOMING CLARE ROAD, TURN RIGHT INTO FOREMAN ROAD, CIRCLE AROUND FOREMAN ROAD AND TURN RIGHT INTO CLARE ROAD, INTO RANDLES ROAD, LEFT INTO N3/ WESTERN FREEWAY, TURN LEFT INTO OLD DUTCH ROAD, TURN RIGHT INTO MARKET ROAD , TURN RIGHT INTO LEOPOLD STREET, TURN RIGHT INTO WARWICK AVENUE, TURN LEFT INTO ETNA ROAD AND INTO THE PINE STREET TAXI RANK.



LGKZNG27-2018-

| Transport Province of Kun Zulu Notel | | | OCT | | |
|---------------------------------------|--|-----------------------|---|--|--|
| | Province of KwaZulu-Natal | | REGION: ALL | | |
| 1) | Application Number: APP0097167 | 2) | Gazette Number: LGKZNG27-2018-OCT | | |
| 3) | Applicant: MJ NGCOBO ID NO. 6408215400085 Association: GINGINDLOVU TAXI ASSOCIATION | 4) | Applicant Address: P O BOX 37554 ESIKHAWINI 3887 | | |
| 5) | Existing Licence Holder: NOT APPLICABLE ID NO. NOT APPLICABLE | 6) | Existing Licence Holder Address: NOT APPLICABLE | | |
| 7) | Type of application: NEW OPERATING LICENCE | 8) | Operating Licence Number: NOTAVAILABLE | | |
| 9) | Vehicle Type: MINIBUS | 10) | 1 X 15 (SEATED) + 0 (STANDING) | | |
| 11) | Region: UTHUNGULU | | | | |
| 12.1 | GINGINDLOVU TAXI RANK TO DURBAN LONGTAXI RANK FROM GINGINDLOVU TAXI RANK, TAKE RIGHT TO R102 PROCEED UNTIL SIBIYA, M4 TAKE M41 GATEWAY, TURN LEFT, REACH M25 INANDA R102 NORTH COAST, N3 DURBAN, TURN LEFT REACH DURBAN CITY TAKE M4 REACH TAKE LEFT, ALBERT STREET, PROCEED REACH R102 MNGENI ROAD, KOLLING STREET, TURN LEFT, TAKE R102, TURN RIGHT TO FIRST AVENUE, LOAD, TAKE RIGHT ARGLE ROAD, READ ROAD, M17, M4 NORTH COAST BEACHES N3, LEOPOLD STREET, TURN RIGHT WARWICK AVEUNUE, BEREA MARKET, PROCEED UNTIL YOU REACH DURBAN STATION DIRECT AND RETURN. | | | | |
| 12.2 | GINGINDLOVU TAXI RANK TO ESHOWE FROM GINGINDLOVU TAXI RANK, TAKE LEFT R10 BUSINESS CENTRE OSBORN ROAD, TURN LEFT MAIN ROAD TO THE TAXI RANK OFF LOAD AND I | , ESHOW | E RAILWAY LINE AND TAKE LEFT REACH THE | | |
| 12.3 | GINGINDLOVU TO STANGER: FROM GINGINDLOVU TAXI RANK R102, TAKE RIG TURN LEFT, TURN RIGHT, R102, CROSS TUGELA REACH KING SHAKA ROAD, TURN LEFT REACH; PASSENGERS DIRECT AND RETURN ALONG THE | N RIVER, 1 STANGER | FAKE GREYTOWN ROAD R74, TAKE RIGHT, R TAXI RANK, OFF LOAD AND LOAD THE | | |
| 12.4 | GINGINDLOVU TO SALVESHE FROM GINGINDLOVU TAXI RANK TURN RIGHT TO AMATIKULU SUBURBS REACH THE CROSSING T LOAD THE PASSENGERS DIRECT AND RETURN | URN RIGI | HT TO D134 TO SALVESHE OFF LOAD AND | | |
| 12.5 | GINGINDLOVU TO EMHLUBULWENI FROM GINGINDLOVU TAXI RANK TURN RIGHT R REACH P23 GO UP STRAIGHT REACH KWAMHLO A2539 TO EMHLUBULWENI OFF LOAD THE PASS ROUTE. | NGO STO | OP TURN LEFT REACH 0719 PROCEED REACH | | |
| 12.6 | GINGINDLOVU TO DOKODWENI NQUTSHININGUI FROM GINGINDLOVU TAXI RANK MAIN STREET T RIGHT ROAD R66 PROCEED TO DOKODWENI TO AND RETURN ALONG THE SAME ROUTE. | TURN LEF | T TO R102 REACH THE STOP STREET TURN | | |
| 12.7 | FROM GINGINDLOVU TAXI RANK TAKE RIGHT RE UNTIL P224 PROCEED PASS ISITHEBE INDUSTR' TAKE RIGHT UNTIL YOU REACH MANDINI SUNDU PASSENGERS DIRECT AND RETURN ALONG THE | Y PROCE JMBILI TA | ED TURN RIGHT TO GCALEKA, PROCEED IXI RANK OFF LOAD AND LOAD THE | | |
| 12.8 | FROM GINGINDLOVU TAXI RANK, TAKE LEFT R10 R102, TURN RIGHT REACH MTUNZINI TAXI RANK RETURN ALONG THE SAME ROUTE. | | | | |
| 12.9 | GINGINDLOVU TAXI RANK TO EMPANGENI FROM GINGINDLOVU TAXI RANK, R102 TAKE LEI CROSS UMLALAZI BRIDGE, GO STRAIGHT TO TA OFF LOAD AND LOAD THE PASSENGERS DIREC | KE R102, | TAKE RIGHT REACH EMPANGENI TAXI RANK | | |
| 12.1 | GINGINDLOVU TAXI RANK TO ESHOWE HOSPITA FROM GINGINDLOVU TAXI RANK, TAKE R102 TUI KANGELLA STREET BUSINESS CENTRE, OSBOR LOAD AND LOAD PASSENGERS DIRECT AND RE | RN LEFT NE ROAD | | | |



GAZETTE LGKZNG27-2018-

REGION: ALL

OCT

GINGINDLOVU TAXI RANK TO MELMOTH FROM GINGINDLOVU TAXI RANK, TAKE LEFT R102 AND TAKE LEFT R66, GO STRAIGHT AND REACH THE RIGHT, TURN REINHOLD STREET, PIET RETIEF STREET, TAKE RIGHT TO VICTORIA STREET, GO STRAIGHT, REACH MELOMOTH TAXI RANK OFF LOAD AND LOAD THE PASSENGERS DIRECT AND RETURN ALONG THE SAME ROUTE 12.12 GINGINDLOVU TAXI RANK TO EMABHOKWENI FROM GINGINDLOVU TAXI RANK, TAKE LEFT TO R102, PROCEED TO STOP STREET, TAKE LEFT TO R66 PROCEED REACH INCINYANE, TURN RIGHT INTO D1656, PROCEED TO EMABHOKWENI OFF LOAD AND LOAD THE PASSENGERS DIRECT AND RETURN ALONG THE SAME ROUTE. 12.13 GINGINDLOVU TAXI RANK TO ENHLANGENYUKE FROM GINGINDLOVU TAXI RANK, TURN LEFT INTO R102, REACH STOP STREET, TURN LEFT TO R66, REACH T-JUNCTION TURN RIGHT TO R102 PROCEED PASS INYEZANE RIVER MASUNDWINI PROCEED TURN LEFT TO P240 PROCEED REACH D1553 PROCEED UNTIL YOU REACH D1552 TO ENHLANGENYUKE OFFLOAD, AND LOAD THE PASSENGERS DIRECT AND RETURN ALONG THE SAME ROUTE. 12.14 GINGINDLOVU TO OBANJENI FROM GINGINDLOVU TAXI RANK TURN LEFT TO R102 PROCEED REACH STOP STREET, TURN LEFT TO R66 PROCEED REACH T JUNCTION TURN RIGHT TO R102 PROCEED PASS INYEZANE RIVER PASS AMASUNDWINI PROCEED REACH P240 PROCEED TURN LEFT REACH D1659 TO OBANJENI OFFLOAD AND LOAD THE PASSENGERS DIRECT AND RETURN ALONG THE SAME ROUTE.



LGKZNG27-2018-OCT

REGION: ALL

Application Number: APP0097503

Applicant: SA MBOKAZI 3) ID NO. 3903045241082

Association: NOT AVAILABLE

2) Gazette Number: LGKZNG27-2018-OCT

4) **Applicant Address:** P O BOX 85 **PAULPIETERSBURG** KWA ZULU NATAL

10)

Existing Licence Holder: NOT APPLICABLE 5)

ID NO. NOT APPLICABLE

Existing Licence Holder Address: 6)

NOT APPLICABLE

7) Type of application: NEW OPERATING LICENCE 8)

1 X 0 (SEATED)

Operating Licence Number: NOTAVAILABLE

11) Region: UTHUKELA

Vehicle Type: OTHER

12.1 I START FROM EMSOCO WHERE MY HOUSE IS SITUATED AND PICK UP 1 CHILD AT KWAZULU NEXT TO THE ROAD AND TAKE 1 CHILD AT KWAMABASA ON THE SAME ROAD AND GO TO EPITSINI AND TAKE 1 CHILD AND AFRER THAT I WILL GO TO ENQULUBENI AND TAKE 3 CHILDREN AND GO TO OPHUZANE PRIMARY SCHOOL AND TAKE 1 CHILD NEXT TO THE SCHOOL AND ALSO IN THE SAME ROAD I WILL PROCEED AND CROSS THE BRIDGE AND AT EDIBHINI I WILL PICK UP 1 CHILD AND I WILL GO PASS THE CLINIC WHEN I REACH KWADASIKA I TAKE 1 CHILD AND GO TO DIBANINI AND TAKE 2 CHILDREN AND GO TO THAYITHAYI AND TAKE 2 CHILDREN AND PROCEED IN THE SAME ROAD UNTI I REACH ENDANDENDE AND TAKE 2 CHILDREN AND GO TO TAKE 1 CHILD AT EPUTSHUTSHWINI AND GO UNTIL I REACH THE T-JUNCTION TO THE TAR-ROAD KNOWN AS PIENRAND ROAD AND TURN LEFT TO DUMBE TOWN AND PROCEED UNTIL I REACH THE T-JUNCTION OF THE PIET RETIEF ROAD I TURN LEFT I WILL GO UNTIL I REACH THE MARK STREET AND AT THE FOUR WAY STOP I TURN LEFT AND PASS THE POLICE STATION AND WHEN I REACH THE FOUR WAY STOP AFTER PASSING THE ROBOT I TURN RIGHT AND WHEN I REACH PAULPIERSBURG PUBLIC SCHOOL ON THE LEFT I DROP THE LEARNERS AT THE GATE AND PARK UNDER THE TREES WAITING FOR THE AFTERNOON SCHOOL OUT.THE SAME SEQUENCE WILL HAPPEN EVEN IN THE AFTERNOON.



LGKZNG27-2018-OCT

REGION: ALL

1) Application Number: APP0099781

3) Applicant: T BUTHELEZI ID NO. 8908015990084

Association: NOT AVAILABLE

5) Existing Licence Holder: NOT APPLICABLE

ID NO. NOT APPLICABLE

2) Gazette Number: LGKZNG27-2018-OCT

4) Applicant Address: BOX 2022 ULUNDI 3838

6) Existing Licence Holder Address:

NOT APPLICABLE

7) Type of application: NEW OPERATING LICENCE

9) Vehicle Type: OTHER

8) Operating Licence Number: NOTAVAILABLE

10) 1 X 16 (SEATED) + 0 (STANDING)

11) Region: ZULULAND

12.1 STARTING POINT AT IHLABA AREA TO PICK UP LEARNERS THEN I DRIVE STRAIGHT TO UPHONDOLWENDLOVU STREET TO PICK UP LEARNERS THEN I TURN RIGHT TO NXUMALO CRECH PICK UP 3 LEARNERS THEN PROCEED TO INKALAKUTHABA STREET TO PICK UP 4 LEARNERS THEN AFTER EXIT C SECTION VIA KING DINIZULU HIGHWAY R66 AT 100M TAKE DETOUR TO THE RIGHT JOIN KING BHEKUZULU STREET IN B-NORTH PICK UP 3 SCHOLARS THEN JOIN EMBELEBELENI STREET TURN RIGHT TO UFASIMBA CRESENT 2 SCHOLARS THEN PROCEED TO PRINCE MANGOSUTHU STREET TO JOIN R66 THE ROBOT THEN PROCEED TO INGWEGWE TO PICK UP 2 SCHOLARS AFTER THAT GO STRAIGHT TO MASIBUMBANE HIGH SCHOOL IN UNIT A TO DROP OFF THEN USE THE SAME ROUTE AFTERNOON WHEN GOING BACK HOME.



LGKZNG27-2018-OCT

REGION: ALL

1) Application Number: APP0100467

3) Applicant: NP ZUNGU ID NO. 6609285260081

Association: BESTER TAXI ASSOCIATION

5) Existing Licence Holder: NOT APPLICABLE ID NO. NOT APPLICABLE

7) Type of application: ADD AUTHORISATIONS/ROUTES

9) Vehicle Type: MINIBUS

11) Region: GREATER NORTH

2) Gazette Number: LGKZNG27-2018-OCT

4) Applicant Address: H 24 BHUBESI ROAD KWA MASHU 4360

6) Existing Licence Holder Address: NOT APPLICABLE

8) Operating Licence Number: LGKZN1403001637

10) 1 X 15 (SEATED) + 0 (STANDING)

12.1 BESTER TO BRIDGE CITY.

FROM BESTER TAXI RANK TO NTUZUMA ACCESS PICK UP PASSENGERS, LEFT TO BRIDGE CITY BOULEVARD, PICK UP PASSENGERS, RIGHT TO BHEJANE, PICK UP PASSENGERS, RIGHT TO NKUNZANA, PICK UP PASSENGERS, RIGHT TO BRIDGE CITY TAXI RANK AND RETURN ON THE SAME ROUTE.

ALTERNATIVE.

FROM BESTER TAXI RANK, LEFT NTUZUMA ACCESS, PICK UP PASSENGERS, RIGHT TO LNDUSTRIAL PARK ROAD, PICK UP PASSENGERS, LEFT TO ABERDARE ROAD, PICK UP PASSENGERS, RIGHT TO HUNSLET DRIVE, PICK UP PASSENGERS, LEFT TO TORVALE CRESCENT, PICK UP PASSENGERS, TORVALE CRESCENT BECOMES BRIDGE CITY BOULEVARD, PICK UPPASSENGERS, LEFT TO NKUNZANA ROAD, INTO BRIDGE CITY TAXI RANK.

12.2 BESTER TO PINETOWN.

FROM BESTER TAXI RANK INTO M25, OFF RAMP TO N2 PROCEED AND OFF-RAMP TO N3 PROCEED AND TURN RIGHT AND OFF-RAMP TO M31 (JOSIAH GUMEDE ROAD), RIGHT TO ANDERSON STREET, LEFT TO STANFIELD TAXI RANK IN PINETOWN.

RETURN ROUTE.

FROM STANFIELD TAXI RANK IN PINETOWN, PICK UP PASSENGERS LEFT TO MOODIE STREET, RIGHT TO JOSIAH GUMEDE STREET, LEFT TO ST JOHN AVENUE AND JOIN M19, OFF-RAMP TO N2, PROCEED AND OFF-RAMP TO M25, PROCEED AND OFF-RAMP AND TURN RIGHT TO NTUZUMA ACCESS AND TURN RIGHT TO BESTER TAXI RANK.

12.3 BESTER TO VERULAM.

FROM BESTER TAXI RANK RIGHT TO NTUZUMA ACCESS, BECOMES PHOENIX LNDUSTRIAL PARK ROAD, LEFT TO PHOENIX HIGHWAY, LEFT TO J G CHAMPION ROAD(M26) LEFT TO GOPAUL HURBANS ROAD, RIGHT TO M27, LEFT TO IRELAND STREET, INTO IRELAND STREET TAXI RANK AND RETURN ON THE SAME ROUTE.

RETURN ROUTE.

FROM IRELAND TAXI RANK IN IRELAND STREET, PICK UP PASSENGERS, RIGHT TO WIGHT TO KS STREET, LEFT TO R102, RIGHT TO J G CHAMPION STREET, (M26), RIGHT TO PHOENIX HIGHWAY, RIGHT TO PHOENIX INDUSTRIAL PARK, LEFT TO BESTER TAXI RANK.



LGKZNG27-2018-OCT

REGION: ALL

12.4 BESTER TO UMHLANGA ROCKS.

FROM BESTER TAXI RANK, INTO NTUZUMA ACCESS, OFF RAMP TO M25, LEFT TO N2, OFF RAMP AND TURN RIGHT TO M 41, OFF-RAMP TO UMHLANGA ROCKS DRIVE (M12), LEFT TO CHART WELL DRIVE, INTO TANAGER WAY TAXI RANK AND RETURN ON THE SAME ROUTE.

RETURN ROUTE.

FROM TANAGER WAY TAXI RANK, PICK UP PASSENGERS INTO CHART WELL DRIVE, RIGHT TO UMHLANGA ROCKS DRIVE, RIGHT TO SAGE WOOD, WAY, RIGHT TO GLEN ANIL STREET, LEFT TO SNEEZE WOOD ROAD, LEFT TO OLD NORTH COAST ROAD, RIGHT TO M25, OFF-RAMP TO NTUZUMA ACCESS, RIGHT TO BESTER TAXI RANK.



LGKZNG27-2018-OCT

REGION: ALL

1) Application Number: APP0100476

Applicant: SM MHLUNGU ID NO. 7808015847089

3)

Association: BESTER TAXI ASSOCIATION

2) Gazette Number: LGKZNG27-2018-OCT

4) Applicant Address: 141 BOWOOD CRESCENT CATO MANOR KWAZULU NATAL

4091

5) Existing Licence Holder: NOT APPLICABLE

ID NO. NOT APPLICABLE

6) Existing Licence Holder Address:

NOT APPLICABLE

7) Type of application: ADD AUTHORISATIONS/ROUTES

ype of application. ADD ACTIONICATIONS/11001E3

LGKZN1403000047

10) 1 X 15 (SEATED) + 0 (STANDING)

Operating Licence Number:

9) Vehicle Type: MINIBUS11) Region: GREATER NORTH

12.1 BESTER TO BRIDGE CITY.

FROM BESTER TAXI RANK TO NTUZUMA ACCESS PICK UP PASSENGERS, LEFT TO BRIDGE CITY BOULEVARD, PICK UP PASSENGERS, RIGHT TO BHEJANE, PICK UP PASSENGERS, RIGHT TO NKUNZANA, PICK UP PASSENGERS, RIGHT TO BRIDGE CITY TAXI RANK AND RETURN ON THE SAME BOUTE

8)

ALTERNATIVE.

FROM BESTER TAXI RANK, LEFT NTUZUMA ACCESS, PICK UP PASSENGERS, RIGHT TO LNDUSTRIAL PARK ROAD, PICK UP PASSENGERS, LEFT TO ABERDARE ROAD, PICK UP PASSENGERS, RIGHT TO HUNSLET DRIVE, PICK UP PASSENGERS, LEFT TO TORVALE CRESCENT, PICK UP PASSENGERS, TORVALE CRESCENT BECOMES BRIDGE CITY BOULEVARD, PICK UPPASSENGERS, LEFT TO NKUNZANA ROAD, INTO BRIDGE CITY TAXI RANK.

12.2 BESTER TO PINETOWN.

FROM BESTER TAXI RANK INTO M25, OFF RAMP TO N2 PROCEED AND OFF-RAMP TO N3 PROCEED AND TURN RIGHT AND OFF-RAMP TO M31 (JOSIAH GUMEDE ROAD), RIGHT TO ANDERSON STREET, LEFT TO STANFIELD TAXI RANK IN PINETOWN.

RETURN ROUTE.

FROM STANFIELD TAXI RANK IN PINETOWN, PICK UP PASSENGERS LEFT TO MOODIE STREET, RIGHT TO JOSIAH GUMEDE STREET, LEFT TO ST JOHN AVENUE AND JOIN M19, OFF-RAMP TO N2, PROCEED AND OFF-RAMP TO M25, PROCEED AND OFF-RAMP AND TURN RIGHT TO NTUZUMA ACCESS AND TURN RIGHT TO BESTER TAXI RANK.

12.3 BESTER TO VERULAM.

FROM BESTER TAXI RANK RIGHT TO NTUZUMA ACCESS, BECOMES PHOENIX LNDUSTRIAL PARK ROAD, LEFT TO PHOENIX HIGHWAY, LEFT TO J G CHAMPION ROAD(M26) LEFT TO GOPAUL HURBANS ROAD, RIGHT TO M27, LEFT TO IRELAND STREET, INTO IRELAND STREET TAXI RANK AND RETURN ON THE SAME ROUTE.

RETURN ROUTE.

FROM IRELAND TAXI RANK IN IRELAND STREET, PICK UP PASSENGERS, RIGHT TO WIGHT TO KS STREET, LEFT TO R102, RIGHT TO J G CHAMPION STREET, (M26), RIGHT TO PHOENIX HIGHWAY, RIGHT TO PHOENIX INDUSTRIAL PARK, LEFT TO BESTER TAXI RANK.



LGKZNG27-2018-OCT

REGION: ALL

12.4 BESTER TO UMHLANGA ROCKS.

FROM BESTER TAXI RANK, INTO NTUZUMA ACCESS, OFF RAMP TO M25, LEFT TO N2, OFF RAMP AND TURN RIGHT TO M 41, OFF-RAMP TO UMHLANGA ROCKS DRIVE (M12), LEFT TO CHART WELL DRIVE, INTO TANAGER WAY TAXI RANK AND RETURN ON THE SAME ROUTE.

RETURN ROUTE.

FROM TANAGER WAY TAXI RANK, PICK UP PASSENGERS INTO CHART WELL DRIVE, RIGHT TO UMHLANGA ROCKS DRIVE, RIGHT TO SAGE WOOD, WAY, RIGHT TO GLEN ANIL STREET, LEFT TO SNEEZE WOOD ROAD, LEFT TO OLD NORTH COAST ROAD, RIGHT TO M25, OFF-RAMP TO NTUZUMA ACCESS, RIGHT TO BESTER TAXI RANK.



LGKZNG27-2018-OCT

REGION: ALL

1) Application Number: APP0101312

 Applicant: N MAZIBUKO ID NO. 6108300418089

Association: AMANGWE-BHEKUZULU TAXI

ASSOCIATION

5) Existing Licence Holder: KT MAZIBUKO

ID NO. 5606145738083

2) Gazette Number: LGKZNG27-2018-OCT

4) Applicant Address: P.O BOX 12 LOSKOP

3330

6) Existing Licence Holder Address:

PO BOX 12 LOSKOP KWAZULU NATAL

3330

7) Type of application: RENEWAL AND DECEASED

TRANSFER

9) Vehicle Type: MINIBUS

8) Operating Licence Number: LGKZN030300040

10) 1 X 13 (SEATED) + 0 (STANDING)

11) Region: UTHUKELA

12.1 AMANGWE TRIBAL COURT TO ESTCOURT

FROM AMANGWE TAXI RANK, LOSKOP ROAD P10 VIA VOVAY ROAD A1308, GONGO ROADA1307, EMANGWENI ROAD L468, NKOMOKAZINI ROAD D1252. MOTEL A1310 NKOMAKAZINI VIA BLOSE D1252, MJWAELI & MOYENI D214, DLANGALAIA STORE, CHOTHWANE PRIMARY SCHOOL, MDUNTSHINI, BONKUHLE HIGH SCHOOL, BATA CO GO TO KWAMDAKANE, LINDOKUHLE STORE, JAFTA STORE, MAYISELA BOTTLE STORE GO TO P10 TOBROOMCLIFFE TO ALEXANDR STREET INTO TAXI RANK. FROM ESTCOURT TOWN PICK UP AT TAXI RANK , ALEXANDRA STREET, JOIN P10 TO MAYISEIA BOTTLE STORE OFF LOADING AND PICKING UP AT JAFTA STORE, LINDOKUHLE, BATA CO, JOINP214 MOYENI, BONOKUHLE, MJWAYELI, DLANGALALA STORE, CHOTHWANE PRIMARY SCHOOL TO AMANGWE TAXI RANK

- 12.2 FROM AMANGWE TAXI RANK TO POINTS WITHIN THE PROVINCE OF KZN ONLY. NO PICKING UP OR SETTING DOWN OF PASSENGERS EN ROUTE.
- 12.3 FROM AMANGWE TRIBAL COURT (TAXI RANK), TAKE LEFT TO P10, LOADING AND OFFLOADING PASSENGERS, PROCEED STRAIGHT UNTIL TAKE LEFT TO EMMAUS HOSPITAL, OFFLOADING ONLY, TAKE RIGHT TO EMMAUS TAXI RANK, OFFLOADING, LOADING PASSENGERS AND RETURN, FROM EMMAUS TAKE P1752, TURN RIGHT TO P10, STRAIGHT TO AMANGWE TRIBAL COURT TAXI RANK.
- 12.4 NGONYAMENI TO ESCOURT.

FROM MNGONYAMENI PASS KWAMAQWE TURN RIGHT TO JOIN D1282, PICK UP AT MADIPHIRI, BUTHELEZI GARAGE, MGANGENI AND OFF LOAD AT BATA SHOE COMPANY, LINDOHUHLE STORE, JAFTER STORE, ROSEDALE DRYCOAT, TESION, MERLY JOIN BROOMDIFF ROAD TO ALEXANDRA STREET AND ENTER ESTCOURT TAXI RANK AND RETURN ALONG THE SAME ROUTE.

12.5 LOSKOP TO DRAKENSBURG SUN.

FROM APPROVED TAXI RANK IN TRIBAL COURT TURN LEFT TO JOIN D128, TURN RIGHT TO CHURIC, SAVEMORE, BONKHULE HIGH SCHOOL, MJUREYELI PRIMARY SCHOOL, BHENGU STORE AND TURN LEFT TO JOIN R600, LOADING AND OFF LOADING AT NESS HOTEL, CHAMPAGNE SPORT, TURN RIGHT TO JOIN SOUTHERN SUN ROAD.

12.6 NGONYAMENI TO ESTCOURT.

FROM NGONYAMENI TAKE D1252, TURN LEFT TO VOVAYI ROAD, LOADING PASSENGERS AT KWAMTHEMBU STORE, MNGUNI STORE, PASS MAYISELA BOTTLE STORE, TURN RIGHT TO P10, OFFLOADING PASSENGERS, PASS BATA SHOE COMPANY, LINDOKUHLE STORE, JAFTER STORE, ROSEDALE, DRYCOTT, TENSION, MORLEGH, JOIN BROOMCLIFF ROAD TO ALEXANDRA STREET TOWARDS TAXI RANK, OFFLOADING, LOADING PASSENGERS AND RETURN ALONG THE SAME ROUTE.

CONTINUES ON PAGE 258 - PART 3



KwaZulu-Natal Province KwaZulu-Natal Provinsie Isifundazwe saKwaZulu-Natali

Provincial Gazette • Provinsiale Koerant • Igazethi Yesifundazwe

(Registered at the post office as a newspaper) • (As 'n nuusblad by die poskantoor geregistreer) (Irejistiwee njengephephandaba eposihhovisi)

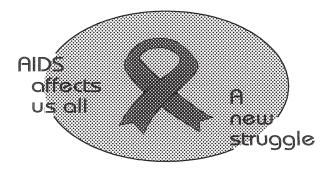
PIETERMARITZBURG

Vol. 12

1 NOVEMBER 2018 1 NOVEMBER 2018 1 KULWEZI 2018 No. 2016

Part 3 of 4

We all have the power to prevent AIDS



Prevention is the cure

AIDS HEWUNE

0800 012 322

DEPARTMENT OF HEALTH

N.B. The Government Printing Works will not be held responsible for the quality of "Hard Copies" or "Electronic Files" submitted for publication purposes







LGKZNG27-2018-OCT

REGION: ALL

12.7 FROM DRYCOTT TAKE P28, KWA NATHAM, TURN RIGHT D75 COTINA, PICK UP PASSENGERS AND OFF LOADING PASSENGERS AT TATAZELA HIGH SCHOOL, CLINIC, TURN RIGHT JOIN P28, SKHAKHANE STORE, BHEKUZULU PRIMARY SCHOOL, JOIN LOMODE ROAD 1384/5, PICK UP PASSENGERS AT KWAMKHWANAZI STORE, NEW CANAAN SCHOOL, PASS ROSEDALE, TURN LEFT JOIN P10, PICK UP AT DRYCOTT STORE, EMKHUNJINI AND TENSION, TURN RIGHT TO MAHLUBI HIGH SCHOOL, LOADING AND OFF-LOADING PASSENGERS, TURN BACK TO P10, TURN RIGHT TO JOIN BHONDWE EPHANGWENI AND BACK JOIN P10, AGAIN LOADING AT ENNERSDALE, TURN RIGHT TO SATABANE STORE, LOADING AND OFF-LOADING PASSENGERS, TURN TO P10, MOORLEIGH, JOIN BROOMCLIFF ROAD, TONGAAT MASONITE, TURN RIGHT, JOIN ALEXANDRA STREET, TURN RIGHT TO HARDING STREET TO ESTCOURT HOSPITAL, TURN TO ESTCOURT TAXI RANK, PICK UP PASSENGERS AND LOADING PASSENGERS.

FROM ESTCOURT TAXI RANK TURN LEFT TO ALEXANDRA STREET, JOIN BROOMCLIFFE ROAD, TURN RIGHT TO JOIN P10, NO PICKING UP PASSENEGSR AT MOERIGH, TENSION, DRYCOTT (CONDITION 3 TO APPLY)

12.8 LOSKOP TO LADYSMITH.

2. FROM AMANGWE TRIBAL COURT (TAXI RANK), TAKE LEFT JOIN P10, PROCEED STRAIGHT, TAKE RIGHT JOIN R600, STRAIGHT TO SPRINGFIELD (WINTERTON), TURN RIGHT STRAIGHT TO LADYSMITH, OFFLOADING PASSENGERS, LOADING AND RETURN, STRAIGHT TO WINTERTON, TAKE SPRINGFIELD, JOIN R600, PROCEED TO P10, TURN RIGHT TO AMANGWE TRIBAL COURT TAXI RANK, PICK UP PASSENGERS AND OFFLOADING PASSENGERS.

12.9 LOSKOP TO BERGVILLE.

FROM AMANGWE TRIBAL COURT (TAXI RANK), TAKE LEFT JOIN P10, LOADING AND TURN RIGHT TO R600, STRAIGHT PASS WINTERTON, NO LOADING PASSENGERS, STRAIGHT TO BERGVILLE TAXI RANK, OFFLOADING PASSENGERS..

RESTRICTION.

FROM BERGVILLE, NO LOADING PASSENGERS, TAKE SPRINGFIELD ROAD TO WINTERTON, BACK TO R600, TURN LEFT TO P10 BACK TO AMANGWE TRIBAL COURT (TAXI RANK).

12.10 WHITE MOUNTAIN POLICE STATION TO ESCOURT.

5. FROM WHITE MOUNTAIN POLICE STATION, TAKE P28, LOADING PASSENGERS THERE, DRIVE THROUGH BHEKUZULU AREA, PASS TATAZELA HIGH SCHOOL, TURN RIGHT TO P10 TENSION, MORLEGH, JOIN BROOM CLIFF ROAD TO ALEXANDRA STREET, TOWARDS TAXI RANK, LOADING PASSENGERS AND RETURN.

- 12.11 FROM AMANGWE TRIBAL COURT (TAXI RANK), TAKE LEFT JOIN P10, LOADING AND OFF LOADING, TURN RIGHT TO R600, STRAIGHT TO WINTERTON, LOADING AND OFFLOADING, LOADING AT WINTERTON AND RETURN ALONG THE SAME ROUTE.
- 12.12 NKOMOKAZINI TO ESCOURT.

FROM NKOMOKAZINI TAKE MOTEL ROAD, TURN LEFT TO P10, OFFLOADING PASSENGERS, BATA SHOE COMPANY, LINDOKUHLE STORE, JAFTER STORE, ROSEDALE, DRYCOTT, TENSION, MORLEGH, JOIN BROOMCLIFF ROAD TO ALEXANDRA STREET TOWARDS TAXI RANK, OFFLOADING, LOADING PASSENGERS AND RETURN ALONG THE SAME ROUTE.

- 12.13 FROM ROSEDALE LOADING PASSENGERS, TURN RIGHT TO P10, PASS DRYCOTT, TENSION, MORLEGH, JOIN BROOMCLIFF ROAD TO ALEXANDRA STREET TOWARDS TAXI RANK, OFFLOADING, LOADING PASSENGERS AND RETURN ALONG THE SAME ROUTE.
- 12.14 FROM KWAVALA, MANDABENI, MADIPHINI, TURN RIGHT TO JOIN D1252, BUTHELEZI GARAGE, PICK UP PASSENGERS AND LOADING TURN RIGHT JOIN P10, OFFLOADING PASSENGERS, NO LOADING PASSENGERS AT BATA SHOE COMPANY, LINDOKUHLE STORE, JAFTER STORE, ROSEDALE, DRYCOTT, TENSION, MORLEGH, JOIN BROOMCLIFF ROAD TO ALEXANDRA STREET TOWARDS TAXI RANK, OFFLOADING, LOADING PASSENGERS AND RETURN ALONG THE SAME ROUTE.



LGKZNG27-2018-OCT

REGION: ALL

12.15 MADOLOBHENI TO ESTCOURT.

11. FROM MADOLOBHENI TAKE D1252, DLOTSHENI, MZONZWQANE, SIMANGAMEHLO, LOADING PASSENGERS THERE, PASS HADEBE STORE, MAGQAWE, MYANGWENI, EMADOLOBHENI, KWAVAL, MANDABENI, MADIPHINI, TURN RIGHT TO JOIN D1252, BUTHELEZI GARAGE, PICK UP PASSENGERS AND LOADING TURN RIGHT JOIN P10, OFFLOADING PASSENGERS, NO LOADING P[ASSENGERS AT BATA SHOE COMPANY, LINDOKUHLE STORE, JAFTEER STORE, ROSEDALE, DRYCOTT, TENSION, MORLEGH, JOIN BROOMCLIFF ROAD TO ALEXANDRA STREET TOWARDS TAXI RANK, OFFLOADING, LOADING PASSENGERS AND RETURN ALONG THE SAME ROUTE.

- 12.16 FROM MANDABENI, MADIPHINI, TURN RIGHT TO JOIN D1252, BUTHELEZI GARAGE, PICK UP AND LOADING PASSENGERS, TURN RIGHT JOIN P10, OFFLOADING PASSENGERS, NO LOADING PASSENGERS AT BATA SHOE COMPANY, LINDOKUHLE STORE, JAFTER STORE, ROSEDALE, DRYCOTT, TENSION, MERLEGH, JOIN BROOMCLIFF ROAD TO ALEXANDRA STREET TOWARDS TAXI RANK OFFLOADING, LOADING PASSENGERS AND RETURN AND RETURN ALONG THE SAME ROUTE.
- 12.17 FROM MAKEKENI TO MADIPHINI, TURN RIGHT TO JOIN D1252, BUTHELEZI GARAGE, PICK UP PASSENGERS AND LOADING PASSENGERS, TURN RIGHT JOIN P10, OFFLOADING PASSENGERS, NO LOADING PASSENGERS AT BATA SHOE COMPANY, LINDOKUHLE STORE, JAFTER STORE, ROSEDALE, DRYCOTT, TENSION, MORLEGH, JOIN BROOMCLIFF ROAD TO ALEXANDRA STREET TOWARDS TAXI RANK, OFFLOADING, LOADING PASSENGERS AND RETURN AND RETURN ALONG THE SAME ROUTE.
- 12.18 FROM NGODINI TO MAKEKENI TO MADIPHINI, TURN RIGHT TO JOIN D1252, BUTHELEZI GARAGE, PICK UP PASSENGERS AND LOADING PASSENGERS, TURN RIGHT JOIN P10, OFFLOADING PASSENGERS, NO LOADING PASSENGERS AT BATA SHOE COMPANY, LINDOKUHLE STORE, JAFTER STORE, ROSEDALE, DRYCOTT, TENSION, MORLEGH, JOIN BROOMCLIFF ROAD TO ALEXANDRA STREET TOWARDS TAXI RANK, OFFLOADING, LOADING PASSENGERS AND RETURN.

FROM ESTCOURT TAXI RANK, TURN LEFT TO ALEXANDRA STREET, JOIN BROOMCLIFF ROAD, TURN RIGHT JOIN P10, NO PICKING PASSENGERS AT MOERIGH, TENSION, DRYCOTT, ROSEDALE, JAPHTAR STORE, BATA SHOE COMPANY, TURN LEFT JOIN D1252, PICK UP PASSENGERS AND OFFLOADING PASSENGERS AT KWABUTHELEZI STORE, MADIPHINI TO NGODINI. (TO PROVIDE A RANK PERMIT)

12.19 FROM NYEZANE TAKE D1252 TO MADIPHINI, TURN RIGHT TO JOIN D1252, BUTHELEZI GARAGE, LOADING PASSENGERS, TURN RIGHT JOIN P10, OFFLOADING PASSENGERS, NO LOADING PASSENGERS AT BATA SHOE COMPANY, LINDOKUHLE STORE, JAFTER, STORE, ROSEDALE, DRYCOTT, TENSION, MORLEGH, JOIN BROOMCLIFF ROAD TO ALEXANDRA STREET TOWARDS TAXI RANK OFFLOADING, LOADING PASSENGERS AND RETURN ALONG THE SAME ROUTE.

12.20 MQEDANDABA TO ESTCOURT.

FROM MQEDANDABA TAKE MOTEL ROAD, LOADING PASSENGERS THERE, JOIN P10, PASS DLANGALALA STORE, MDUNTSHINI, MJWAYELI, BHENGU STORE, SAVEMORE, CLINIC, BATA SHOE COMPANY, KWAMDAKANE, LOSKOP POLICE STATION, LINDOKUHLE STORE, JAFTER STORE, ROSEDALE, DRYCOTT, TENSION, MORLEGH JOIN BROOMCLIFF ROAD TO ALEXANDRA STREET TOWARDS TAXI RANK, OFFLOADING, LOADING AND RETURN ALONG THE SAME ROUTE.

RETURN.

FROM ESTCOURT TAXI RANK, TURN LEFT TO ALEXANDRA STREET, JOIN BROOMCLIFFE ROAD, TURN RIGHT P10, NO PICKING PASSENGERS AT MOERIGH, TENSION, DRYCOTT, PICK UP PASSENGERS AT ROSEDALE, JAPHTAR STORE, TURN RIGHT TO MQEDANDABA.

12.21 TATANE TO ESTCOURT.

FROM TATANE TAKE ROAD P10 TO ESTCOURT LOADING PASSENGERS AT AMANGWE TAXI RANK, PASS BATA SHOE COMPANY, ALONG THE WAY, PASS LINDOKUHLE STORE, JAFTER STORE, ROSEDALE, NO LOADING PASSENGERS AT DRYCOTT, TENSION, MORLEGH, JOIN BROOMCLIFF ROAD TO ALEXANDRA STREET TOWARDS TAXI RANK, OFFLOADING, LOADING PASSENGERS.

RETURN.

FROM ESTCOURT TAXI RANK, TURN LEFT TO ALEXANDRA STREET, JOIN BROOMCLIFFE ROAD, TURN RIGHT JOIN P10, NO PICKING UP PASSENGERS AT MOERIGHT, TENSION, DRYCOTT, PICK UP PASSENGERS AT ROSEDALE, JAPTHAR STORE, BATA SHOE COMPANY, STRAIGHT TO AMANGWE TRIBAL COURT TAXI RANK.



LGKZNG27-2018-OCT

REGION: ALL

12.22 FROM DLANGALALA STORE LOSKOP MDUTSHINI JOIN D214 MJWAYELI PRIMARY SCHOOL BHENGU STORE. SAVE MOR STORE, CLINIC JOIN P10 LOADING, BATA SHOE CO. KWAMDAKANE, LOSKOP POLICE STATION, LINDOKUHLE DRYCOTT STORE OFF – LOADING TENISIN MOONILIEGH TURN LEFT JOIN BROOMCLIFF ROAD, TONGAAT, MASONITE TURN RIGHT JOIN ALEXANDRA STREET TURN RIGHT COME TO ESTCOURT.

FROM ESTCOURT TAXI RANK TURN LEFT TO PHILIP STREET AND TURN RIGHT TO LOSKOP ROAD P10 TO AMANGWE TAXI RANK AND RETURN.

12.23 MYANGWENI TO ESTCOURT.

FROM AMANGWE TAXI RANK VIA D1252 MYANGWENI, SLIMANGAMEHLO, EMADOLOBHENI, MFOLOMA, NYAMAMBI, MANDABENI, NGODINI OFF LOADING AT LOSKOP AT THE P10 NO LOADING GO TO ESTCOURT TAXI RANK VIA BROOMCLIFF ROAD TO ALEXANDRA STREET INTO TAXI RANK.



LGKZNG27-2018-OCT

REGION: ALL

Application Number: APP0101501

Applicant: SM MHLUNGU ID NO. 7808015847089

3)

Association: BESTER TAXI ASSOCIATION

Gazette Number: LGKZNG27-2018-OCT 2)

4) **Applicant Address:** 141 BOWOOD CRESCENT **CATO MANOR** KWAZULU NATAL

Existing Licence Holder: NOT APPLICABLE 5)

ID NO. NOT APPLICABLE

6) **Existing Licence Holder Address:**

NOT APPLICABLE

Type of application: ADD AUTHORISATIONS/ROUTES 7)

8)

10)

Operating Licence Number: LGKZN1403001787

1 X 12 (SEATED) + 0 (STANDING)

Vehicle Type: MINIBUS 11) Region: GREATER NORTH

12.1 BESTER TO BRIDGE CITY.

> FROM BESTER TAXI RANK TO NTUZUMA ACCESS PICK UP PASSENGERS, LEFT TO BRIDGE CITY BOULEVARD, PICK UP PASSENGERS, RIGHT TO BHEJANE, PICK UP PASSENGERS, RIGHT TO NKUNZANA, PICK UP PASSENGERS, RIGHT TO BRIDGE CITY TAXI RANK AND RETURN ON THE SAME ROUTE

ALTERNATIVE.

FROM BESTER TAXI RANK, LEFT NTUZUMA ACCESS, PICK UP PASSENGERS, RIGHT TO LNDUSTRIAL PARK ROAD, PICK UP PASSENGERS, LEFT TO ABERDARE ROAD, PICK UP PASSENGERS, RIGHT TO HUNSLET DRIVE, PICK UP PASSENGERS, LEFT TO TORVALE CRESCENT, PICK UP PASSENGERS, TORVALE CRESCENT BECOMES BRIDGE CITY BOULEVARD, PICK UPPASSENGERS, LEFT TO NKUNZANA ROAD, INTO BRIDGE CITY TAXI RANK.

12.2 BESTER TO PINETOWN.

> FROM BESTER TAXI RANK INTO M25, OFF RAMP TO N2 PROCEED AND OFF-RAMP TO N3 PROCEED AND TURN RIGHT AND OFF-RAMP TO M31 (JOSIAH GUMEDE ROAD), RIGHT TO ANDERSON STREET, LEFT TO STANFIELD TAXI RANK IN PINETOWN.

RETURN ROUTE.

FROM STANFIELD TAXI RANK IN PINETOWN, PICK UP PASSENGERS LEFT TO MOODIE STREET, RIGHT TO JOSIAH GUMEDE STREET, LEFT TO ST JOHN AVENUE AND JOIN M19, OFF-RAMP TO N2, PROCEED AND OFF-RAMP TO M25, PROCEED AND OFF-RAMP AND TURN RIGHT TO NTUZUMA ACCESS AND TURN RIGHT TO BESTER TAXI RANK.

12.3 BESTER TO VERULAM.

> FROM BESTER TAXI RANK RIGHT TO NTUZUMA ACCESS, BECOMES PHOENIX LNDUSTRIAL PARK ROAD, LEFT TO PHOENIX HIGHWAY, LEFT TO J G CHAMPION ROAD(M26) LEFT TO GOPAUL HURBANS ROAD, RIGHT TO M27, LEFT TO IRELAND STREET, INTO IRELAND STREET TAXI RANK AND RETURN ON THE SAME ROUTE.

RETURN ROUTE.

FROM IRELAND TAXI RANK IN IRELAND STREET, PICK UP PASSENGERS, RIGHT TO WIGHT TO KS STREET, LEFT TO R102, RIGHT TO J G CHAMPION STREET, (M26), RIGHT TO PHOENIX HIGHWAY, RIGHT TO PHOENIX INDUSTRIAL PARK, LEFT TO BESTER TAXI RANK.



LGKZNG27-2018-OCT

REGION: ALL

12.4 BESTER TO UMHLANGA ROCKS.

FROM BESTER TAXI RANK, INTO NTUZUMA ACCESS, OFF RAMP TO M25, LEFT TO N2, OFF RAMP AND TURN RIGHT TO M 41, OFF-RAMP TO UMHLANGA ROCKS DRIVE (M12), LEFT TO CHART WELL DRIVE, INTO TANAGER WAY TAXI RANK AND RETURN ON THE SAME ROUTE.

RETURN ROUTE.

FROM TANAGER WAY TAXI RANK, PICK UP PASSENGERS INTO CHART WELL DRIVE, RIGHT TO UMHLANGA ROCKS DRIVE, RIGHT TO SAGE WOOD, WAY, RIGHT TO GLEN ANIL STREET, LEFT TO SNEEZE WOOD ROAD, LEFT TO OLD NORTH COAST ROAD, RIGHT TO M25, OFF-RAMP TO NTUZUMA ACCESS, RIGHT TO BESTER TAXI RANK.



LGKZNG27-2018-OCT

REGION: ALL

1) Application Number: APP0101504

3) Applicant: SM MHLUNGU ID NO. 7808015847089

Association: BESTER TAXI ASSOCIATION

2) Gazette Number: LGKZNG27-2018-OCT

4) Applicant Address: 141 BOWOOD CRESCENT CATO MANOR KWAZULU NATAL

4091

5) Existing Licence Holder: NOT APPLICABLE

ID NO. NOT APPLICABLE

6) Existing Licence Holder Address:

1 X 14 (SEATED) + 0 (STANDING)

NOT APPLICABLE

7) Type of application: ADD AUTHORISATIONS/ROUTES

8) Operating Licence Number:

LGKZN1403001786

9) Vehicle Type: MINIBUS11) Region: GREATER NORTH

12.1 BESTER TO BRIDGE CITY.

FROM BESTER TAXI RANK TO NTUZUMA ACCESS PICK UP PASSENGERS, LEFT TO BRIDGE CITY BOULEVARD, PICK UP PASSENGERS, RIGHT TO BHEJANE, PICK UP PASSENGERS, RIGHT TO NKUNZANA, PICK UP PASSENGERS, RIGHT TO BRIDGE CITY TAXI RANK AND RETURN ON THE SAME BOUTE

10)

ALTERNATIVE.

FROM BESTER TAXI RANK, LEFT NTUZUMA ACCESS, PICK UP PASSENGERS, RIGHT TO LNDUSTRIAL PARK ROAD, PICK UP PASSENGERS, LEFT TO ABERDARE ROAD, PICK UP PASSENGERS, RIGHT TO HUNSLET DRIVE, PICK UP PASSENGERS, LEFT TO TORVALE CRESCENT, PICK UP PASSENGERS, TORVALE CRESCENT BECOMES BRIDGE CITY BOULEVARD, PICK UPPASSENGERS, LEFT TO NKUNZANA ROAD, INTO BRIDGE CITY TAXI RANK.

12.2 BESTER TO PINETOWN.

FROM BESTER TAXI RANK INTO M25, OFF RAMP TO N2 PROCEED AND OFF-RAMP TO N3 PROCEED AND TURN RIGHT AND OFF-RAMP TO M31 (JOSIAH GUMEDE ROAD), RIGHT TO ANDERSON STREET, LEFT TO STANFIELD TAXI RANK IN PINETOWN.

RETURN ROUTE.

FROM STANFIELD TAXI RANK IN PINETOWN, PICK UP PASSENGERS LEFT TO MOODIE STREET, RIGHT TO JOSIAH GUMEDE STREET, LEFT TO ST JOHN AVENUE AND JOIN M19, OFF-RAMP TO N2, PROCEED AND OFF-RAMP TO M25, PROCEED AND OFF-RAMP AND TURN RIGHT TO NTUZUMA ACCESS AND TURN RIGHT TO BESTER TAXI RANK.

12.3 BESTER TO VERULAM.

FROM BESTER TAXI RANK RIGHT TO NTUZUMA ACCESS, BECOMES PHOENIX LNDUSTRIAL PARK ROAD, LEFT TO PHOENIX HIGHWAY, LEFT TO J G CHAMPION ROAD(M26) LEFT TO GOPAUL HURBANS ROAD, RIGHT TO M27, LEFT TO IRELAND STREET, INTO IRELAND STREET TAXI RANK AND RETURN ON THE SAME ROUTE.

RETURN ROUTE.

FROM IRELAND TAXI RANK IN IRELAND STREET, PICK UP PASSENGERS, RIGHT TO WIGHT TO KS STREET, LEFT TO R102, RIGHT TO J G CHAMPION STREET, (M26), RIGHT TO PHOENIX HIGHWAY, RIGHT TO PHOENIX INDUSTRIAL PARK, LEFT TO BESTER TAXI RANK.



LGKZNG27-2018-OCT

REGION: ALL

12.4 BESTER TO UMHLANGA ROCKS.

FROM BESTER TAXI RANK, INTO NTUZUMA ACCESS, OFF RAMP TO M25, LEFT TO N2, OFF RAMP AND TURN RIGHT TO M 41, OFF-RAMP TO UMHLANGA ROCKS DRIVE (M12), LEFT TO CHART WELL DRIVE, INTO TANAGER WAY TAXI RANK AND RETURN ON THE SAME ROUTE.

RETURN ROUTE.

FROM TANAGER WAY TAXI RANK, PICK UP PASSENGERS INTO CHART WELL DRIVE, RIGHT TO UMHLANGA ROCKS DRIVE, RIGHT TO SAGE WOOD, WAY, RIGHT TO GLEN ANIL STREET, LEFT TO SNEEZE WOOD ROAD, LEFT TO OLD NORTH COAST ROAD, RIGHT TO M25, OFF-RAMP TO NTUZUMA ACCESS, RIGHT TO BESTER TAXI RANK.



LGKZNG27-2018-OCT

REGION: ALL

1) Application Number: APP0101953

3) Applicant: □ UMILILE (PTY) LTD ID NO. 2015/004452/07 Association: NOT AVAILABLE

5) Existing Licence Holder: BI MDLULI

ID NO. 6108025338083

7) Type of application: NORMAL TRANSFER AND

CONVERSION

9) Vehicle Type: BUS

11) Region: UMGUNGUNDLOVU

2) Gazette Number: LGKZNG27-2018-OCT

4) Applicant Address: P.O. BOX 14014 PIETERMARITZBURG 3201

6) Existing Licence Holder Address:

P.O. BOX 334 CATO RIDGE 3680

8) Operating Licence Number: 1250426

10) 1 X 36+ (SEATED) + 0 (STANDING)

12.1 FROM MKHIZE STORE, TABLE MOUNTAIN TO EAST STREET PIETERMARITZBURG VI INKANYEZENI, LION PARK ROAD, OLD MAIN ROAD TO PIETERMARITZBURG, LAINFIELD PARK, ASHBURTON, MKHONDENI TURN RIGHT TO TESTING GROUND JOIN DURBAN ROAD, COMMERCIAL ROAD, TURN RIGH TO LONG MARKET STREET TURN LEFT TO RETIEF STREET TURN RIGHT TO BERG STREET TO EAST STREET BUS RANK. GO BACK TO MKHIZE STORE FROM EAST STREET BUS RANK TURN RIGHT TO PRINCE ALFRED STREET, TURN LEFT TO COMMERCIAL ROAD AND CONTINUE TO THE SAME DIRECTION TO MKHIZE STORE.

ORGANISED PARTIES

PERSONS WHO HAVE ORGANISED THEMSELVES INTO A GROUP ND THEIR PERSONAL EFFECTS FROM NKANYEZINI SCHOOL IN TABLE MOUNTAIN, MAGESTERIAL DISTRICT OF PIETERMARITZBURG TO POINTS WITHIN AN AREA WITH A RADIUS OF 240 (TWO HUNDRED AND FORTY) KILOMETERS THEREFROM AND RETURN TO NKANYEZINI SCHOOL IN TABLE MOUNTAIN.



LGKZNG27-2018-OCT

REGION: ALL

1) Application Number: APP0102173

3) Applicant: JM MTHIYANE ID NO. 6703036608084 Association: NOT AVAILABLE 2) Gazette Number: LGKZNG27-2018-OCT

4) Applicant Address: EMABHOKWENI HLABISA KWAZULU-NATAL 3937

5) Existing Licence Holder: NOT APPLICABLE

ID NO. NOT APPLICABLE

Existing Licence Holder Address:

NOT APPLICABLE

7) Type of application: NEW OPERATING LICENCE

8) Operating Licence Number: NOTAVAILABLE

9) Vehicle Type: OTHER 10) 1 X 0 (SEATED)

11) Region: UMKHANYAKUDE

12.1 FROM EMABHOKWENI GO STRAIGHT TO THE BUS STOP PICK UP AND PROCEED TO THE NEXT STOP AT EMPHOLA TAKE MORE LEARNERS AND PROCEED TO KWAMELUSI OMUHLE PRIMARY SCHOOL DROP LEARNERS. TAKE LEFT TO ESIBANI S.P SCHOOL AND DROP MORE LEARNERS AND PROCEED TO KWAHLABISA PRIMARY SCHOOL AND DROP LEARNERS AND USE THE SAME ROUTES AFTERNOON BACK HOME.

This gazette is also available free online at www.gpwonline.co.za



LGKZNG27-2018-OCT

REGION: ALL

Application Number: APP0102189

Applicant: MM NZUZA ID NO. 6604065467089

3)

12.1

Association: NOT AVAILABLE

2) Gazette Number: LGKZNG27-2018-OCT

4) **Applicant Address:** EMANSIZA AREA **HLABISA**

KWAZULU-NATAL

3937

Existing Licence Holder: NOT APPLICABLE

ID NO. NOT APPLICABLE

Existing Licence Holder Address:

NOT APPLICABLE

Type of application: NEW OPERATING LICENCE 7)

Operating Licence Number: NOTAVAILABLE

1 X 0 (SEATED)

Vehicle Type: OTHER 9)

11) Region: UMKHANYAKUDE

FROM EMANSIZA AREA PICK UP LEARNERS PROCEED STRAIGHT PASS POLICE STATION JOIN D1923 ROAD DROP LEARNERS AT MPANZAKAZI PRIMARY SCHOOL THEN PROCEED STRAIGHT WITH D1923 ROAD DROP NDABAZAMANINA HIGH SCHOOL. TURN LEFT JOIN MIAN ROAD AND DROP LEARNERS AT

8)

10)

EKUPHINDISENI PRIMARY SCHOOL. USE THE SAME ROUTES AFTERNOON BACK HOME



LGKZNG27-2018-OCT

REGION: ALL

1) Application Number: APP0102602

Applicant: RJ MAHLABA
 ID NO. 4310150233087

Association: MPUMALANGA AND DISTRICT TAXI

ASSOCIATION

5) Existing Licence Holder: TP MAHLABA

ID NO. 7010035498080

2) Gazette Number: LGKZNG27-2018-OCT

4) Applicant Address:

B138 HLOPHE RD, MPUMALANGA TOWN SHIP HAMMARSDALE

3700

6) Existing Licence Holder Address:

P.O BOX 221 SWEETHOME FARM KWAZULU-NATAL KWA-ZULU NATAL 3740

7) Type of application: DECEASED TRANSFER AND NEW 8) OPERATING LICENCE

9) Vehicle Type: MINIBUS

Operating Licence Number: LKNKZN0116014

10) 1 X 13 (SEATED) + 0 (STANDING)

11) Region: DURBAN WEST

12.1 | ROUTE 1.

MPUMALANGA - PIETERMARITZBURG (via Church Street)

Inbound:

From Mpumalanga, P385, N3, N3/P338 (Umlaas Road) Interchange, N3, Market Road Interchanger, N3, Bhambatha (Greytown), Church, Masukwana (East), Boom Street to Boom / Retief Taxi Terminal (KPC0013)

Outbound:

From Boom / Taxi Terminal (KPC0013), Boom Street, Masukwana Street (East), Echo Road, Orthmann, N3, N3/P338 (Umlaas Road), Interchange, N3, P385

ALTERNATIVE - Inbound

(A)

P385, N3, P418, Church Street, VR Plank Square (Camperdown Taxi Rank – KPX0021, VR Plank Square, Shepstone, Bishop, P418, N3 / P338 (Umlaas Road) Interchange, N3, Market Road Interchange, N3, Bhambatha (Greytown), Church Street, Masukwana (East), Boom

(B)

P385, N3, P418, Church Street, VR Plank Square (Camperdown Taxi Rank – KPX 0021), VR Plank Square, Shepstone, Bishop, P418, N3 / P338 (Umlaas Road), Interchange, N3, Market Road Interchange, N3, Armitage, Chatterton, Boshoff, Boom Street, Retief Street, Pietermaritz Street, Pine Street, Boom Street

ALTERNATIVE - Outbound

(A)

Boom Street, Masukwana (East), Echo, Orthmann, N3, N3 / P338 (Umlaas Road) Interchange, P418, Church Street, VR Plank Square, Shepstone, Bishop, P418, N3, P385

RESTRICTIONS

Along Market Road, off-ramp to Market Road, on-ramp, only offloading of passengers is permitted. The loading of passengers along this section of the route is not permitted



LGKZNG27-2018-OCT

REGION: ALL

12.2 ROUTE 2.

MPUMALANGA – CAMPERDOWN

Inbound: Forward From: Mpumalanga

Route: P385, N3, P418, Church Street, VR Plank Square

To: Camperdown Taxi Rank – Adjacent to Camperdown Station (KPC 0021)

Outbound: Return

From: Camperdown Taxi Rank – Adjacent to Camperdown Station (KPC0021)

Route: VR Plank Square, Shepstone, Bishop, P418, N3, P385

To: Mpumalanga



LGKZNG27-2018-OCT

REGION: ALL

Gazette Number: LGKZNG27-2018-OCT

1) **Application Number: APP0102643**

3) Applicant: MM NGONYAMA ID NO. 5606025644088

Association: SINAMUVA TAXI ASSOCIATION

4) Applicant Address:

4001

165 ABERE DARE DRIVE **PHOENIX DURBAN**

5) Existing Licence Holder: NOT APPLICABLE

ID NO. NOT APPLICABLE

Existing Licence Holder Address:

NOT APPLICABLE

7) Type of application: ADD AUTHORISATIONS/ROUTES 8) **Operating Licence Number:**

LGKZN1403001729

9) Vehicle Type: MINIBUS

1 X 15 (SEATED) + 0 (STANDING) 10)

11) Region: GREATER NORTH

12.1 FORWARD JOURNEY

> FROM KWAMASHU HOSTEL TO MUSA ROAD RIGHT TO NTOKOZO ROAD, PICK UP PASSENGERS, RIGHT TO JABULA ROAD, PICK UP PASSENGERS, RIGHT TO BANTUBANHLE ROAD, PICK UP PASSENGERS, LEFT TO SIVUMELWANO ROAD, PICK UP PASSENGER INTO XOLANI ROAD, PICK UP PASSENGERS, INTO MUSA ROAD, PICK UP PASSENGERS, RIGHT TO MALANDELA ROAD, PICK UP PASSENGERS, INTO M25, PICK UP PASSENGERS, OFF-RAMP TO BHEJANE ROAD, RIGHT TO NKUNZANA ROAD, TO BRIDGE CITY TAXI RANK.

2)

RETURN JOURNEY

FROM BRIDGE CITY TAXI RANK TO NKUNZANA ROAD, LEFT TO BHEJANE, INTO BRIDGE CITY BOULEVARD, RIGHT TO TORVALLE, RIGHT TO MALANDELA ROAD, LEFT TO MUSA ROAD, TO KWAMASHU TAXI RANK.

ALTERNATIVE ROUTE

FROM KWAMASHU TAXI RANK TO MUSA ROAD, PICK UP PASSENGERS, INTO MALANDELA ROAD, PICK PASSENGERS, RIGHT TO HUNSLETT, PICK UP PASSENGERS, LEFT TO MARUBI NOGANGA WAY, PICK UP PASSENGERS, LEFT TO NOMASWAZI, PICK UP PASSENGERS, RIGHT TO HEIRESSES, PICK UP PASSENGERS, LEFT TO MALANDELA ROAD, PICK UP PASSENGERS, RIGHT TO M25, OFF-RAMP TO NTUZUMA ACCESS, RIGHT TO BOULEVARD, RIGHT TO NKUNZANA ROAD, LEFT TO BRIDGE CITY TAXI RANK AND RETURN ON THE SAME ROUTE.



LGKZNG27-2018-OCT

REGION: ALL

Application Number: APP0102646

3) **Applicant: MM NGONYAMA** ID NO. 5606025644088

Existing Licence Holder: NOT APPLICABLE **ID NO. NOT APPLICABLE**

7) Type of application: ADD AUTHORISATIONS/ROUTES

Vehicle Type: MINIBUS 9)

Association: SINAMUVA TAXI ASSOCIATION

DURBAN 4001

165 ABERE DARE DRIVE

PHOENIX

Applicant Address:

Existing Licence Holder Address: NOT APPLICABLE

Gazette Number: LGKZNG27-2018-OCT

Operating Licence Number: LGKZN1403000469

1 X 15 (SEATED) + 0 (STANDING) 10)

11) Region: GREATER NORTH 12.1 FORWARD JOURNEY

> FROM KWAMASHU HOSTEL TO MUSA ROAD RIGHT TO NTOKOZO ROAD, PICK UP PASSENGERS, RIGHT TO JABULA ROAD, PICK UP PASSENGERS, RIGHT TO BANTUBANHLE ROAD, PICK UP PASSENGERS, LEFT TO SIVUMELWANO ROAD, PICK UP PASSENGER INTO XOLANI ROAD, PICK UP PASSENGERS, INTO MUSA ROAD, PICK UP PASSENGERS, RIGHT TO MALANDELA ROAD, PICK UP PASSENGERS, ÍNTO M25, PICK UP PASSENGERS, OFF-RAMP TO BHEJANE ROAD, RIGHT TO NKUNZANA ROAD, TO BRIDGE

2)

4)

8)

CITY TAXI RANK.

RETURN JOURNEY

FROM BRIDGE CITY TAXI RANK TO NKUNZANA ROAD, LEFT TO BHEJANE, INTO BRIDGE CITY BOULEVARD, RIGHT TO TORVALLE, RIGHT TO MALANDELA ROAD, LEFT TO MUSA ROAD, TO KWAMASHU TAXI RANK.

ALTERNATIVE BOLITE

FROM KWAMASHU TAXI RANK TO MUSA ROAD, PICK UP PASSENGERS, INTO MALANDELA ROAD, PICK PASSENGERS, RIGHT TO HUNSLETT, PICK UP PASSENGERS, LEFT TO MARUBI NOGANGA WAY, PICK UP PASSENGERS, LEFT TO NOMASWAZI, PICK UP PASSENGERS, RIGHT TO HEIRESSES, PICK UP PASSENGERS, LEFT TO MALANDELA ROAD, PICK UP PASSENGERS, RIGHT TO M25, OFF-RAMP TO NTUZUMA ACCESS, RIGHT TO BOULEVARD, RIGHT TO NKUNZANA ROAD, LEFT TO BRIDGE CITY TAXI RANK AND RETURN ON THE SAME ROUTE.

2)

7)

12.1



GAZETTE

LGKZNG27-2018-OCT

REGION: ALL

Application Number: APP0103168

3) Applicant: CHIPPAS BUS SERVICE

Association: NOT AVAILABLE

ID NO. 2000/072998/23

Existing Licence Holder: G H DESAI T/A CHIPPAS BUS 6)

ID NO. 5601145073086

SERVICE G H DESAI T/A CHIPPAS BUS SERVICE

Type of application: NORMAL TRANSFER AND

9) Vehicle Type: BUS

CONVERSION

11) Region: UTHUKELA

4) **Applicant Address:**

P.O BOX 91 DANHAUSER 3080

Existing Licence Holder Address:

Gazette Number: LGKZNG27-2018-OCT

P.O BOX 91 DANHAUSER 3080

8) **Operating Licence Number: 253498**

10) 1 X 70 (SEATED) + 0 (STANDING)



LGKZNG27-2018-OCT

REGION: ALL

Application Number: APP0103506

3) **Applicant:** □ CHIPPAS BUS SERVICE ID NO. 2000/072988/23

Association: NOT AVAILABLE

Existing Licence Holder: G H DESAI T/A CHIPPAS BUS 6) SERVICE G H DESAI T/A CHIPPAS BUS SERVICE

ID NO. 5601145073086

Type of application: RENEWAL AND NORMAL 7) TRANSFER AND CONVERSION

Vehicle Type: BUS

11) Region: UTHUKELA

4) **Applicant Address:**

Gazette Number: LGKZNG27-2018-OCT

P.O BOX 91 DANNHAUSER 3080

2)

Existing Licence Holder Address:

P.O BOX 91 DANNHAUSER 3080

8) **Operating Licence Number: 253136**

10) 1 X 70 (SEATED) + 0 (STANDING)

12.1 AS PER ANNEXTURE FOR CHIPPASVARIOUS ROUTES 7)

12.1



GAZETTE

LGKZNG27-2018-OCT

REGION: ALL

Application Number: APP0103512

3) **Applicant:** □ CHIPPAS BUS SERVICE ID NO. 2000/072998/23

Association: NOT AVAILABLE

Existing Licence Holder: G H DESAI T/A CHIPPAS BUS 6)

ID NO. 5601145073086

SERVICE G H DESAI T/A CHIPPAS BUS SERVICE

Type of application: RENEWAL AND NORMAL

9) Vehicle Type: BUS

11) Region: UTHUKELA

TRANSFER AND CONVERSION

2)

4)

3080 **Existing Licence Holder Address:**

Gazette Number: LGKZNG27-2018-OCT

P.O BOX 91 DANNHAUSER

DANNHAUSER

P.O BOX 91

Applicant Address:

3080

8) Operating Licence Number: 1251109

10) 1 X 69 (SEATED) + 0 (STANDING)

AS PER ANNEXTURE FOR CHIPPASVARIOUS ROUTES



LGKZNG27-2018-OCT

REGION: ALL

Application Number: APP0103520

3) **Applicant:** □ CHIPPAS BUS SERVICE ID NO. 2000/072998/23

Association: NOT AVAILABLE

Existing Licence Holder: G H DESAI T/A CHIPPAS BUS 6) SERVICE G H DESAI T/A CHIPPAS BUS SERVICE

ID NO. 5601145073086

Type of application: RENEWAL AND NORMAL 7) TRANSFER AND CONVERSION

Vehicle Type: BUS

11) Region: UTHUKELA

Gazette Number: LGKZNG27-2018-OCT 2)

4) **Applicant Address:** P.O BOX 91 DANNHAUSER 3080

Existing Licence Holder Address:

P.O BOX 91 DANNHAUSER 3080

8) **Operating Licence Number: 255629**

10) 1 X 66 (SEATED) + 22 (STANDING)

12.1 AS PER ANNEXTURE FOR CHIPPASVARIOUS ROUTES

4)

6)



GAZETTE

LGKZNG27-2018-OCT

REGION: ALL

1) Application Number: APP0103594

3) Applicant: MS MADLOPHA ID NO. 7902185927084 Association: NOT AVAILABLE 2) Gazette Number: LGKZNG27-2018-OCT

Applicant Address: P O BOX 105 JOZINI KWAZULU-NATAL

5) Existing Licence Holder: NOT APPLICABLE

ID NO. NOT APPLICABLE

Existing Licence Holder Address:

NOT APPLICABLE

7) Type of application: NEW OPERATING LICENCE

8) Operating Licence Number: NOTAVAILABLE

10) 1 X 0 (SEATED)

3969

9) Vehicle Type: OTHER

11) Region: UMKHANYAKUDE

12.1 FROM OTHOBOTHINI AREA PICK UP LEARNERS PROCEED WITH GRAVEL ROAD TO MSIYANE AREA PICK UP LEARNERS, PROCEED TO SINETHEMBA COMBINED SCHOOL DROP OFF LEARNERS. USE THE SAME ROUTE IN THE AFTERNOON TO GO BACK HOME.



LGKZNG27-2018-OCT

REGION: ALL

Application Number: APP0103598

3) Applicant: MR ZULU ID NO. 5612025412088

Association: NOT AVAILABLE

2) Gazette Number: LGKZNG27-2018-OCT

4) **Applicant Address: PO BOX 588**

JOZINI

KWAZULU-NATAL

5) Existing Licence Holder: NOT APPLICABLE

ID NO. NOT APPLICABLE

Existing Licence Holder Address: 6)

NOT APPLICABLE

Type of application: NEW OPERATING LICENCE 7)

8)

Operating Licence Number: NOTAVAILABLE

Vehicle Type: OTHER

10) 1 X 0 (SEATED)

11) Region: UMKHANYAKUDE

12.1 FROM MAKHONYENI AREA PICK UP LEARNERS PROCEED WITH GRAVEL ROAD TO NTENGA PICK UP LEARNERS, PROCEED TO MAKHONYENI PICK UP LEARNERS, JOIN MAIN ROAD PASS JOZINI MALL, PASS POLICE STATION TURN RIGHT TO JOZINI PRIMARY SCHOOL DROP OFF LEARNERS AND PROCEED TO JURIE STEYN CHRISTAIN ACADEMY TO DROP OFF LEARNERS. USE THE SAME ROUTE IN THE AFTERNOON BACK HOME.



LGKZNG27-2018-OCT

REGION: ALL

Application Number: APP0103599

3) Applicant: MR ZULU ID NO. 5612025412088

Association: NOT AVAILABLE

2) Gazette Number: LGKZNG27-2018-OCT

4) Applicant Address: PO BOX 588

JOZINI

KWAZULU-NATAL

10)

Existing Licence Holder: NOT APPLICABLE 5)

ID NO. NOT APPLICABLE

Existing Licence Holder Address: NOT APPLICABLE 6)

Type of application: NEW OPERATING LICENCE 7)

1 X 0 (SEATED)

Operating Licence Number: NOTAVAILABLE 8)

Vehicle Type: OTHER

11) Region: UMKHANYAKUDE

FROM MAKHONYENI AREA PICK UP LEARNERS JOIN MAIN ROAD TO MAMFENE AREA PICK UP 12.1 LEARNERS AND PROCEED STRAIGHT TO KWA MKHULU TO KWAMABASO PICK UP LEARNERS TURN BACK JOIN MAIN ROAD TO SNETHEZEKILE COMBINED SCHOOL PROCEED WITH MAIN ROAD PASS JOZINI MALL, PASS POLICE STATION TURN LEFT TO JURIE STEYN CHRISTIAN ACADEMY. USE THE

SAME ROUTE BACK HOME.



LGKZNG27-2018-OCT

REGION: ALL

Application Number: APP0103602

Applicant: SN MBATHA ID NO. 8501045836086

3)

12.1

Association: NOT AVAILABLE

2) Gazette Number: LGKZNG27-2018-OCT

4) **Applicant Address:** OTHOBOTHINI AREA

JOZINI

KWAZULU-NATAL

3969

Existing Licence Holder: NOT APPLICABLE

ID NO. NOT APPLICABLE

Existing Licence Holder Address:

NOT APPLICABLE

1 X 0 (SEATED)

Type of application: NEW OPERATING LICENCE 7)

8)

Operating Licence Number: NOTAVAILABLE

Vehicle Type: OTHER 9)

11) Region: UMKHANYAKUDE

FROM OTHOBOTHINI AREA PICK UP LEARNERS, TURN LEFT JOIN MAIN ROAD PASS JOZINI BRIDGE AND PASS JOZINI TOWN TO ZIBUKWENI AREA DROP OFF LEARNERS AT JOZINI PRIMARY SCHOOL. TURN BACK TO NDLANZI AREA PICK UP LEARNERS AND TURN BACK TO JOZINI PRIMARY SCHOOL

10)

DROP OFF LEARNERS. USE THE SAME ROUTES IN THE AFTERNOON BACK HOME.



LGKZNG27-2018-OCT

REGION: ALL

1) Application Number: APP0103603

3) Applicant: NT MASANGO ID NO. 7904145924086 Association: NOT AVAILABLE 2) Gazette Number: LGKZNG27-2018-OCT4) Applicant Address:

Applicant Address: GEDLEZA AREA JOZINI

KWAZULU-NATAL

3969

5) Existing Licence Holder: NOT APPLICABLE

ID NO. NOT APPLICABLE

6) Existing Licence Holder Address:

NOT APPLICABLE

7) Type of application: NEW OPERATING LICENCE

8) Operating Licence Number: NOTAVAILABLE

10) 1 X 0 (SEATED)

9) Vehicle Type: OTHER

11) Region: UMKHANYAKUDE

12.1 FROM GEDLEZA AREA PICK UP LEARNERS PROCEED TO BIVA PICK UP LEARNERS PROCEED TO MALOBENI AREA PICK UP LEARNERS TO ENJULA PRIMARY SCHOOL DROP OFF TO IZWELISHA SECONDARY SCHOOL DROP OFF AND PROCEED TO ISIQAKATHI PRIMARY SCHOOL DROP OFF LEARNERS. USE THE SAME ROUTES IN REVERSE BACK HOME.



LGKZNG27-2018-OCT

REGION: ALL

Application Number: APP0103604

3) Applicant: MB MABIKA ID NO. 7102055464082

Association: NOT AVAILABLE

Existing Licence Holder: NOT APPLICABLE 5)

ID NO. NOT APPLICABLE

Type of application: NEW OPERATING LICENCE 7)

11) Region: UMKHANYAKUDE

Vehicle Type: OTHER 9)

2) Gazette Number: LGKZNG27-2018-OCT

4) **Applicant Address:** OTHOBOTHINI AREA JOZINI

> KWAZULU-NATAL 3969

Existing Licence Holder Address:

NOT APPLICABLE

Operating Licence Number: NOTAVAILABLE 8)

1 X 0 (SEATED) 10)

12.1 FROM OTHOBOTHINI AREA INTO TAR ROAD PICK UP LEARNERS AT MSIYANE PROCEED STRAIGHT WITH THE SAME ROAD TO SNETHEZEKILE COMBINED SCHOOL DROP OFF LEARNERS AND PROCEED TO NETHEZEKA PRIMARY SCHOOL DROP OFF LEARNERS. USE THE SAME ROUTES IN REVERSE BACK 3)



GAZETTE

LGKZNG27-2018-OCT

REGION: ALL

1) Application Number: APP0103618

Applicant: SS HLABISA ID NO. 9606115387081

Association: NOT AVAILABLE

2) Gazette Number: LGKZNG27-2018-OCT

4) Applicant Address: MANDABUYA AREA

JOZINI

KWAZULU-NATAL

3969

5) Existing Licence Holder: NOT APPLICABLE

ID NO. NOT APPLICABLE

6) Existing Licence Holder Address:

Operating Licence Number: NOTAVAILABLE

NOT APPLICABLE

7) Type of application: NEW OPERATING LICENCE

10) 1 X 0 (SEATED)

9) Vehicle Type: OTHER

11) Region: UMKHANYAKUDE

12.1 FROM MANDABUYA AREA PROCEED TO ZWELINKOSI PICK UP LEARNERS THEN GO TO MAKHANYA PICK UP LEARNERS PROCEED TO MLOBENI PICK UP LEARNERS, MATIKWE PROCEED TO JOZINI TOWN PASS POLICE STATION PROCEED STRAIGHT TO MTIKWE PRIMARY SCHOOL DROP OFF AND PROCEED TO BEVULA HIGH SCHOOL DROP OFF LEARNERS. USE THE SAME ROUTE IN THE AFTERNOON BACK

8)

HOME.



LGKZNG27-2018-OCT

REGION: ALL

1) Application Number: APP0103619

3) Applicant: ZN NHLENYAMA ID NO. 6901255465083 Association: NOT AVAILABLE 2) Gazette Number: LGKZNG27-2018-OCT

4) Applicant Address: OTHOBHOTHINI AREA JOZINI

KWAZULU-NATAL 3969

5) Existing Licence Holder: NOT APPLICABLE

ID NO. NOT APPLICABLE

6) Existing Licence Holder Address:

NOT APPLICABLE

7) Type of application: NEW OPERATING LICENCE

8) Operating Licence Number: NOTAVAILABLE

9) Vehicle Type: OTHER 10) 1 X 0 (SEATED)

11) Region: UMKHANYAKUDE

12.1 FROM OTHOBOTHINI AREA TURN LEFT INTO MIAN ROAD THWASENI AREA PICK UP LEARNERS AND PROCEED TO GALIYENI AREA PICK UP LEARNERS AND DROP THEM AT OTHOBOTHINI PRIMARY SCHOOL. USE THE SAME ROUTE IN THE AFTERNOONTO TAKE THEM BACK HOME.



LGKZNG27-2018-OCT

REGION: ALL

Application Number: APP0103622

3) Applicant: Z NKOSI ID NO. 5508135468087

Association: NOT AVAILABLE

2) Gazette Number: LGKZNG27-2018-OCT

4) Applicant Address: MKHONJENI AREA JOZINI

KWAZULU-NATAL

3969

8)

Existing Licence Holder: NOT APPLICABLE 5)

ID NO. NOT APPLICABLE

Existing Licence Holder Address: 6)

Operating Licence Number: NOTAVAILABLE

NOT APPLICABLE

Type of application: NEW OPERATING LICENCE 7)

1 X 0 (SEATED) 10)

Vehicle Type: OTHER 9)

11) Region: UMKHANYAKUDE

12.1 FROM MKHONJENI AREA PICK UP LEARNERS JOIN GRAVEL ROAD TO SINETHEZEKILE COMBINED SCHOOL DROP OFF LEARNERS, PROCEED TO SIBONGILE AREA PICK UP LEARNERS TURN LEFT TO HLALANATHI AREA PICK UP LEARNERS AND PROCEED TO INJULA COMBINED SCHOOL DROP OFF

LEARNERS. USE THE SAME ROUTE IN THE AFTERNOON BACK HOME.



LGKZNG27-2018-OCT

REGION: ALL

Gazette Number: LGKZNG27-2018-OCT

1) Application Number: APP0103623

3) Applicant: ZN NHLENYAMA ID NO. 6901255465083 Association: NOT AVAILABLE 4) Applicant Address: OTHOBHOTHINI AREA

JOZINI

KWAZULU-NATAL

3969

2)

5) Existing Licence Holder: NOT APPLICABLE

ID NO. NOT APPLICABLE

Existing Licence Holder Address:

NOT APPLICABLE

7) Type of application: NEW OPERATING LICENCE

8) Operating Licence Number: NOTAVAILABLE

9) Vehicle Type: OTHER

11) Region: UMKHANYAKUDE

10) 1 X 0 (SEATED)

12.1 FROM OTHOBOTHINI AREA TURN LEFT INTO MIAN ROAD THWASENI AREA PICK UP LEARNERS AND PROCEED TO GALIYENI AREA PICK UP LEARNERS AND DROP THEM AT OTHOBOTHINI PRIMARY SCHOOL. USE THE SAME ROUTE IN THE AFTERNOONTO TAKE THEM BACK HOME.



LGKZNG27-2018-OCT

REGION: ALL

1) Application Number: APP0103625

3) Applicant: SE KHUMALO ID NO. 7802025565088 Association: NOT AVAILABLE 2) Gazette Number: LGKZNG27-2018-OCT4) Applicant Address:

Applicant Address: EMACHIBINI AREA JOZINI

KWAZULU-NATAL

3969

5) Existing Licence Holder: NOT APPLICABLE

ID NO. NOT APPLICABLE

6) Existing Licence Holder Address:

NOT APPLICABLE

7) Type of application: NEW OPERATING LICENCE

8) Operating Licence Number: NOTAVAILABLE

9) Vehicle Type: OTHER

11) Region: UMKHANYAKUDE

10) 1 X 22 (SEATED) + 0 (STANDING)

12.1 FROM MACHIBINI AREA PICK UP LEARNERS JOIN MAIN ROAD PICK UP AT MAVELA STOP PROCEED TO MPHOLWENI AREA PASS JOZINI TOWN, JOZINI MALL TO NETHEZEKA PRIMARY SCHOOL DROP



LGKZNG27-2018-OCT

REGION: ALL

1) Application Number: APP0103627

3) Applicant: SE KHUMALO ID NO. 7802025565088 Association: NOT AVAILABLE 2) Gazette Number: LGKZNG27-2018-OCT

4) Applicant Address: EMACHIBINI AREA JOZINI KWAZULU-NATAL

3969

5) Existing Licence Holder: NOT APPLICABLE

ID NO. NOT APPLICABLE

6) Existing Licence Holder Address:

NOT APPLICABLE

7) Type of application: NEW OPERATING LICENCE

Operating Licence Number: NOTAVAILABLE

9) Vehicle Type: OTHER

12.1

10) 1 X 22 (SEATED) + 0 (STANDING)

11) Region: UMKHANYAKUDE

FROM MACHIBINI AREA TO MAKHONYENI AREA PICK UP LEARNERS TURN RIGHT TO MIAN ROAD PASS JOZINI TOWN INTO N2 TURN LEFT TO GOLELA ROAD DROP LEARNERS AT GOLELA PRIMARY SCHOOL. USE THE SAME ROUTE BACK HOME.

8)



LGKZNG27-2018-OCT

REGION: ALL

1) Application Number: APP0103628

3) Applicant: SE KHUMALO ID NO. 7802025565088

Association: NOT AVAILABLE

2) Gazette Number: LGKZNG27-2018-OCT

4) Applicant Address: EMACHIBINI AREA JOZINI

KWAZULU-NATAL

3969

5) Existing Licence Holder: NOT APPLICABLE

ID NO. NOT APPLICABLE

6) Existing Licence Holder Address:

NOT APPLICABLE

7) Type of application: NEW OPERATING LICENCE

1 X 22 (SEATED) + 0 (STANDING)

Operating Licence Number: NOTAVAILABLE

9) Vehicle Type: OTHER

11) Region: UMKHANYAKUDE

12.1 FROM MACHIBINI AREA TO MAKHONYENI AREA PICK UP LEARNERS TURN RIGHT TO MIAN ROAD PASS JOZINI TOWN INTO N2 TURN LEFT TO GOLELA ROAD DROP LEARNERS AT GOLELA PRIMARY SCHOOL.

8)

10)

USE THE SAME ROUTE BACK HOME.



LGKZNG27-2018-OCT

REGION: ALL

Gazette Number: LGKZNG27-2018-OCT

Application Number: APP0103632

3) Applicant: SE KHUMALO ID NO. 7802025565088 **Association: NOT AVAILABLE** 4) **Applicant Address:** EMACHIBINI AREA

8)

10)

2)

JOZINI KWAZULU-NATAL

3969

Existing Licence Holder: NOT APPLICABLE

ID NO. NOT APPLICABLE

Existing Licence Holder Address:

NOT APPLICABLE

Type of application: NEW OPERATING LICENCE 7)

1 X 21 (SEATED) + 0 (STANDING)

Operating Licence Number: NOTAVAILABLE

Vehicle Type: OTHER 9)

12.1

11) Region: UMKHANYAKUDE

FROM MACHIBINI AREA PICKUP LEARNERS PROCEED TO MAIN ROAD TO MAVELA PICK UP LEARNERS PROCEED TO MPHOLWENI AREA PASS JOZINI TOWN, JOZINI MALL TO SNETHEZEKILE COMBINED

SCHOOL. USE THE SAME ROUTE IN THE AFTERNOON BACK HOME.



LGKZNG27-2018-OCT

REGION: ALL

Application Number: APP0103646

3) Applicant: LS FAKUDE ID NO. 8603155718086

Association: NOT AVAILABLE

4) Applicant Address:

MAJOZINI AREA

JOZINI

KWAZULU-NATAL

3969

2)

Existing Licence Holder: NOT APPLICABLE 5)

ID NO. NOT APPLICABLE

Existing Licence Holder Address:

Gazette Number: LGKZNG27-2018-OCT

NOT APPLICABLE

Type of application: NEW OPERATING LICENCE 7)

8) **Operating Licence Number: NOTAVAILABLE** 1 X 15 (SEATED) + 0 (STANDING)

Vehicle Type: OTHER 9)

12.1

11) Region: UMKHANYAKUDE

FROM MACHINI AREA TURN RIGHT TO MAIN ROAD PICK UP LEARNERS PASS POLICE STATION TO JOZINI TOWN PICKUP LEARNERS PROCEED SNETHEZEKILE COMBINED SCHOOL DROP OFF LEARNERS

10)

PROCEED TO MAGROUNDINI AREA PICK UP LEARNERS AT KHAYA STORE AND PROCEED TO LAVECON

AREA PICK UP LEARNERS TO KWANKOSI AREA PICK UP LEARNERS, PROCEED TO JOZINI PRIMARY SCHOOL DROP OFF LEARNERS. USE THE SAME ROUTES AFTERNOON BACK HOME.



LGKZNG27-2018-OCT

REGION: ALL

1) Application Number: APP0103669

3) Applicant: GI MTHEMBU ID NO. 8002035789088

Association: NOT AVAILABLE

2) Gazette Number: LGKZNG27-2018-OCT

4) Applicant Address: MAPHINYA AREA

JOZINI KWAZULU-NATAL

3969

5) Existing Licence Holder: NOT APPLICABLE

ID NO. NOT APPLICABLE

Existing Licence Holder Address:

Operating Licence Number: NOTAVAILABLE

NOT APPLICABLE

7) Type of application: NEW OPERATING LICENCE

9) Vehicle Type: OTHER 10) 1 X 0 (SEATED)

11) Region: UMKHANYAKUDE

12.1 FROM NDOMSA P449 ROAD PICK UP LEARNERS AT MAMLAMBO PROCEED STRAIGHT WITH P449 ROAD JOIN D9 ROAD TO NETHEZEKA PRIMARY SCHOOL DROP OFF LEARNERS. USE THE SAME ROUTES IN THE AFTERNOON TAKING THE KIDS BACK HOME.

8)



LGKZNG27-2018-OCT

REGION: ALL

1) Application Number: APP0103674

3) Applicant: RM MACWELE ID NO. 8410305932082 Association: NOT AVAILABLE 2) Gazette Number: LGKZNG27-2018-OCT

4) Applicant Address: KWAQHOQHOQHO AREA JOZINI KWAZULU-NATAL 3969

5) Existing Licence Holder: NOT APPLICABLE

ID NO. NOT APPLICABLE

6) Existing Licence Holder Address:

NOT APPLICABLE

7) Type of application: NEW OPERATING LICENCE

8) Operating Licence Number: NOTAVAILABLE

9) Vehicle Type: OTHER 10) 1 X 0 (SEATED)

11) Region: UMKHANYAKUDE

12.1 FROM KWAQHOQHOQHO AREA INTO GRAVEL ROAD TO SMUNGUMUNGU PICK UP LEARNERS PROCEED TO EZINKUNINI AREA PICK UP LEARNERS TO NTANDANE AREA PICK UP LEARNERS PASS JOZINI TOWN TO JOZINI PRIMARY SCHOOL DROP OFF PROCEED TO JURIE STEYN CHRISTIAN ACADEMY DROP OFF LEARNERS TO PIXLAND SCHOOL DROP OFF LEARNERS TURN BACK TO KWAQHOQHOQHO AT KWAGWALIGWALI PICK UP AND MPOMPOZA PICK UP PROCEED PASS JOZINI TOWN TO JOZINI PRIMARY SCHOOL DROP OFF LEARNERS TURN LEFT TO PIXLAND SCHOOL DROP OFF LEARNERS AND PROCEED TO JOY HOUSE SCHOOL DROP OFF LEARNERS. USE THE SAME ROUTES AFTERNOON BACK HOME.



LGKZNG27-2018-OCT

REGION: ALL

Application Number: APP0103678

Applicant: SM MPONTSHANE ID NO. 7804026030088

3)

Association: NOT AVAILABLE

2) Gazette Number: LGKZNG27-2018-OCT

4) **Applicant Address:** MBHEKANDODA

JOZINI

KWAZULU-NATAL

3969

Existing Licence Holder: NOT APPLICABLE

ID NO. NOT APPLICABLE

Existing Licence Holder Address:

NOT APPLICABLE

Type of application: NEW OPERATING LICENCE 7)

Operating Licence Number: NOTAVAILABLE

1 X 0 (SEATED) 10)

8)

9) Vehicle Type: OTHER 11) Region: UMKHANYAKUDE

FROM BHEKINDODA AREA PICKUP LEARNERS PROCEED STRAIGHT TO OPHONDWENI PRIMARY 12.1 SCHOOL DROP OFF LEARNERS. USE THE SAME ROUTE IN THE AFTERNOON TO DROP THEM BACK HOME.

This gazette is also available free online at www.gpwonline.co.za



LGKZNG27-2018-OCT

REGION: ALL

1) Application Number: APP0103681

3) Applicant: SZ ZIKHALI ID NO. 8108145396084

Association: NOT AVAILABLE

2) Gazette Number: LGKZNG27-2018-OCT

4) Applicant Address: MLOTHENI AREA JOZINI

KWAZULU-NATAL

3969

5) Existing Licence Holder: NOT APPLICABLE

ID NO. NOT APPLICABLE

Existing Licence Holder Address:

NOT APPLICABLE

7) Type of application: NEW OPERATING LICENCE

8) Operating Licence Number: NOTAVAILABLE

9) Vehicle Type: OTHER

10) 1 X 0 (SEATED)

11) Region: UMKHANYAKUDE

12.1 FROM MLOTHENI AREA JOIN P449 ROAD TO 17 AREA PICK UP LEARNERS TO 16 AREA PICK UP LEARNERS PROCEED TO MAPHAYA AREA PICK UP LEARNERS TO SINETHEZEKILE COMBINED SCHOOL DROP OFF LEARNERS PROCEED TO NETHEZEKA PRIMARY SCHOOL DROP OFF LEARNERS AND PROCEED STRAIGHT TO PASS JOZINI MALL, POLICE STATION TO JOZINI PRIMARY SCHOOL DROP OFF LEARNERS. USE THE SAME ROUTE IN THE AFTERNOON BACK HOME.



LGKZNG27-2018-OCT

REGION: ALL

) Application Number: APP0103737

3) Applicant: BZ DLAMINI ID NO. 7301185776080

Association: NOT AVAILABLE

2) Gazette Number: LGKZNG27-2018-OCT

4) Applicant Address: OTHOBOTHINI AREA JOZINI

KWAZULU-NATAL

3969

5) Existing Licence Holder: NOT APPLICABLE

ID NO. NOT APPLICABLE

Existing Licence Holder Address:

Operating Licence Number: NOTAVAILABLE

NOT APPLICABLE

7) Type of application: NEW OPERATING LICENCE

9) Vehicle Type: OTHER 10) 1 X 0 (SEATED)

11) Region: UMKHANYAKUDE

12.1 FROM OTHOBOTHINI AREA TO KWANDLANZI STORE PICK UP LEARNERS PROCEED TO MADONSELA AREA PICK UP LEARNERS PROCEED STRAIGHT TO MSIYANE HOSPITAL PICK UP LEARNERS PROCEED TO OTHOBOTHINI PRIMARY SCHOOL DROP OFF LEARNERS TURN JOIN MAIN ROAD TO SHAYAMOY STORE PICK UP LEARNERS TO ENGWENI ZONE PICK UP LEARNERS TURN BACK TO OTHOBOTHINI PRIMARY SCHOOL DROP OFF LEARNERS.USE THE SAME ROUTES AFTERNOON BACK HOME.

8)



LGKZNG27-2018-OCT

REGION: ALL

1) Application Number: APP0103781

 Applicant: PN SEGOPOLO ID NO. 5402210495084

Association: MADADENI TAXI OWNERS ASSOCIATION

5) Existing Licence Holder: BJ SEGAPOLO

ID NO. 5008305546085

2) Gazette Number: LGKZNG27-2018-OCT

4) Applicant Address: P.O BOX 14451 MADADENI 2951

6) Existing Licence Holder Address:

Operating Licence Number: 254261

MADADENI 2950

7) Type of application: DECEASED TRANSFER AND NEW 8)

OPERATING LICENCE AND CONVERSION

9) Vehicle Type: MINIBUS TAXI

10) 1 X 9-16 (SEATED) + 0 (STANDING)

11) Region: AMAJUBA

12.1 FROM NEWCASTLE TO VEREENIGING

FROM NEWCASTLE TAXI RANK EXIT WITH VOLKTREKKER STREET AND TURN LEFT TO 34 KIRKLAND STREET AND TURN LEFT TO 31 ALLEN STREET AND TURN LEFT TO ROAD R34 TURN RIGHT TO R103 AND TURN LEFT TO R51 AND TURN RIGHT TO ROAD N3 AND TURN LEFT R54 TO VEREENIGING ENTER THE GENGHERTZOG STREET TURN RIGHT WITH STADICITY AND TURN LEFT TO UNION STREET AND TURN LEFT TO BEACON FIELD ENTER TO APPROVED VEREENIGING TAXI RANK AND RETURN USING THE SAME ROUTE.

12.2 NEWCASTLE TO DUNDEE.

FROM NEWCASTLE APPROVED TAXI RANK PROCEED ACROSS TERMINUS STREET, ENTER VOORTREKKER STREET TURN LEFT TO KIRKLAND STREET, TURN RIGHT ENTER ALLEN STREET, PROCEED TURN LEFT TO N11 PROCEED STRAIGHT TURN LEFT TO R621 VIA NDH ENTER PROCEED STRAIGHT VIA HUTTERNSPRUT TURN LEFT TO DUNDEE ENTER LANDMAN STREET TURN LEFT ENTER DUNDEE APPROVED TAXI RANK RETURN WITH SAME ROUTE TO NEWCASTLE.

12.3 NEWCASTLE TO EMPANGENI.

FROM MADADENI SECTION 6 AND NEWCASTLE TAXI RANK. FROM NEWCASTLE TAXI RANK PROCEED ACROSS TERMINUS STREET INTO VOORTREKKER STREET, TURN LEFT AT KIRKLAND STREET, TURN RIGHT AT ALLEN STREET PROCEED STRAIGHT VIA ARBOR PARK SUBURB, TURN LEFT INTO N11 ROAD PROCEED STRAIGHT TURN RIGHT TO P483 ROAD VIA BLAAUBOSCH OSIZWENI TO UTRECHT, TURN RIGHT AT UTRECHT ROAD INTERSECTION ENTER R34 ROAD PROCEED STRAIGHT TURN LEFT AT BLOODRIVER ENTER R33 ROAD AND R34 PROCEED STRAIGHT VIA STILWATER BP GARAGE ON ROAD TO VRYHEID, TURN RIGHT AT CROSS ROADS BEFORE ENTERING VRYHEID PROCEED ON R34 ROAD VIA VRYHEID PROCEED STRAIGHT VIA MELMOTH, TURN LEFT AT ENKWALINI NDUNDULU AREA PROCEED STRAIGHT ON R34 ENTER EMPANGENI MAIN ROAD TURN RIGHT AT BOXER SHOPPING CENTER ENTER ?A? TAXI RANK EMPANGENI, RETURN SAME ROUTE TO MADADENI SECTION 6 NEWCASTLE.

12.4 NEWCASTLE TO LADYSMITH.

FROM NEWCASTLE APPROVED TAXI RANK PROCEED ACROSS TERMINUS STREET ENTER VOORTREKKER STREET TURN LEFT AT KIRKLAND STREET, TURN RIGHT ENTER ALLEN STREET, TURN RIGHT TO N11 JOIN CRAWCHAW STREET, TURN LEFT ENTER LADYSMITH APPROVED TAXI RANK RETURN WITH THE SAME ROUTE TO NEWCASTLE.

12.5 IMPONDO/BAHLOKAZI.

FROM NEWCASTLE APPROVED TAXI RANK, TURN RIGHT AT TERMINUS STREET, TURN LEFT AT GURTHERLAND STREET, TURN RIGHT AT SCOTTS STREET, VIA PICK N PAY SHOPPING CENTRE, PROCEED STRAIGHT VIA CAPRICORNA HOTEL, ENTER BOUNDARY STREET AT LENOXTON TOWNSHIP, PROCEED VIA CALTEX GARAGE (PETROL), VIA RICHVIEW CIVIC HALL, VIA BABS SCRAP YARD, VIA NCANDU COMBINED SCHOOL, TURN LEFT AT CHEMSFORD ROAD, VIA FARMERS ASSOCIATION AUCTION SALE, TURN RIGHT TO ROAD D502 TO EKUSENI YOUTH DEVELOPMENT CENTRE, ENTER CHEMPSFORD ROAD, PROCEED STRAIGHT. AT CHEMPSFORD DAM, TURN RIGHT INTO ROAD R621 TO BAHLOKAZI HIGH SCHOOL. RETURN WITH THE SAME ROAD R621 FROM HAIGH SCHOOL VIA CHEMSFORD WATER WORKS. RETURN WITH THE SAME ROUTE FROM GIJIMA SCHOOL R621, TURN RIGHT AT CHELMSFORD DAM. RETURN WITH THE SAME ROUTE TO NEWCASTLE APPROVED TAXI RANK.



LGKZNG27-2018-OCT

| 200 | Province of KwaZulu-Natal | REGION: ALL |
|-------|--|---|
| 12.6 | NEWCASTLE TO NORMANDIEN. | |
| | FROM NEWCASTLE TAXI RANK EXIT WITH TERMINUS STRE TURN RIGHT WITH SCOTT STREET TO LENNOXTON WITH R RETURNING USING SAME ROUTE. | |
| 12.7 | NEWCASTLE TO ESTCOURT. FROM NEWCASTLE APPROVED TAXI RANK, TURN RIGHT A STREET, TURN RIGHT ENTER ALLEN STREET, TURN RIGHT TURN TO PETERS ROAD, TURN RIGHT TO COLENSE ROAD, ROAD, TURN RIGHT TO HARDING STREET ENTER APPROVE THE SAME ROUTE TO NEWCASTLE. | TO N11, TURN LEFT TO HELPMEKKAR, TURN LEFT TO R103, ENTER ALEXANDRA |
| 12.8 | NEWCASTLE TO PITERMARITZBURG. FROM NEWCASTLE APPROVED TAXI RANK PROCEED ACRO VOORTREKKER STREET, TURN LEFT TO KIRKLAND STREET TURN LEFT TO N11, TURN LEFT TO HELPMEKKAR ROAD, TU INDUSTRIAL, TURN RIGHT TO COLENSO ROAD, TURN RIGHT TURN LEFT TO EAST STREET ENTER PIETERMARITZBURG SAME ROUTE TO NEWCASTLE. | T, TURN RIGHT ENTER ALLEN STREET, JRN RIGHT TO PETERS ROAD THROUGH T TON3, TURN LEFT TO CHURCH STREET, |
| 12.9 | NEWCASTLE TO DURBAN. FROM NEWCASTLE APPROVED TAXI RANK, PROCEED ACR VOORTREKKER STREET, TURN LEFT INTO KIRKLAND STRE PROCEED STRAIGHT, TURN RIGHT TO N11, TURN LEFT TO ROAD, TURN RIGHT TO COLENSO ROAD, TURN LEFT TO R1 STREET, TURN LEFT TO ALBERT ROAD, TURN RIGHT TO MN TAXI RANK CORNER OF UMNGENI ROAD AND OSBORN ROANEWCASTLE. | ET, TURN RIGHT ENTER ALLEN STREET HELPMEKKAR, TURN RIGHT TO PETERS 03, TURN LEFT TO N3, TURN LEFT TO ALICE NGENI ROAD ENTER APPROVED DURBAN |
| 12.10 | MADADENI TO SECTION 6 IN NEWCASTLE TO NONGOMA. FROM MADADENI SECTION 6 PROCEED STRAIGHT TO CAVAINTERSECTION ENTER P483 ROAD, VIA OSIZWENI TO UTRE INTERSECTION ENTER R34 ROAD PROCEED STRAIGHT VIA BLOOD RIVER ENTER R33 AND R34 TO VRYHEID PROCEED REACHING VRYHEID ON REACHING R34 ROAD PROCEED SENTER R69 ROAD LOUWSBURG, PROCEED STRAIGHT VIA INTERPRESE ROAD VIA NGOME FOREST, VIA BENEED PROCEED STRAIGHT ENTER NONGOMA TAXI RANK, RETURAND NEWCASTLE. | CCHT, TURN RIGHT AT UTRECHT ROAD NHLAZADELO SCHOOL, TURN LEFT AT STRAIGHT AT CROSS ROADS BEFORE TRAIGHT VIA BHEKUZULU TOWNSHIP DRIEFONTEIN, VIA CORONATION, TURN DICT HOSPITAL TO NONGOMA TOWN |
| 12.11 | FROM APPROVES TAXI RANK IN NEWCASTLE PROCEED ST VOORTREKKER STREET, TURN LEFT AT KIRKLAND STREET STRAIGHT, VIA ARBOR PARK SUBURB, TURN LEFT ENTER N ROAD VIA OSIZWENI ROAD TO UTRECHT, TURN RIGHT AT L ROAD. PROCEED STRAIGHT AT BLOOD RIVER CROSSROAD ROAD TO NQUTHU APPROVED TAXI RANK DESTINATION, R | T, TURN RIGHT AT ALLEN STREET PROCEED N11 ROAD THEN TURN RIGHT INTO P483 UTRECHT ROAD INTERSECTION ENTER R34 O PROCEED ACROSS R33 ROAD ENTER P54 |
| 12.12 | FROM APPROVED TAXI RANK IN NEWCASTLE PROCEED ST VOORTREKKER STREET, TURN LEFT AT KIRKLAND STREET STRAIGHT, VIA ARBOR PARK SUBURB. TURN LEFT ENTER IN VIA OSIZWENI TO UTRECHT, TURN RIGHT AT UTRECHT ROPROCEED STRAIGHT AT BLOOD RIVER PROCEED STRAIGH NQUTHU, TURN LEFT AT KWAGRACE SHOPPING CENTRE P MONDLO. TURN LEFT TO MONDLO TAXI RANK. RETURN SAI | T, TURN RIGHT AT ALLEN STREET PROCEED N11 ROAD, TURN RIGHT INTO P483 ROAD AD INTERSECTION ENTER ROAD R34 ROAD. IT ACROSS R33 ROAD ENTER P54 ROAD TO PROCEED STRAIGHT ON THAT ROAD ENTER |
| 12.13 | FROM NEWCASTLE TAXI RANK AND FROM MADADENI SECT RANK IN NEWCASTLE PROCEED STRAIGHT ACROSS TERM STREET, TURN LEFT AT KIRKLAND STREET, TURN RIGHT A' STRAIGHT VIA ARBOR PARK SUBURBS, TURN LEFT ENTER RIGHT INTO P483 PROCEED STRAIGHT TURN LEFT AT CAVI RETURN THE SAME ROAD TO CAVERN ROBOT, TURN LEFT OSIZWENI TO UTRECHT, TURN RIGHT AT UTRECHT ROAD I | INUS STREET, INTO VOORTREKKER T ALLAN STREET (MAIN STREET) PROCEED N11 ROAD PROCEED STRAIGHT, TURN ERN ROBOT TO (PICK UP POINT) SECTION 6 AT ROBOT, ENTER P483 ROAD, VIA |



LGKZNG27-2018-OCT

REGION: ALL

12.14 NEWCASTLE TO FRANKFORT

FROM NEWCASTLE TAXI RANK EXIT WITH VOORTREKKER STREET AND TURN LEFT TO 34 KIRKLAND STREET AND TURN LEFT TO 31 ALLEN STREET AND TURN LEFT TO ROAD R34 TURN RIGHT TO R103 AND TURN LEFT TO R34 ENTER WITH BACK STREET FRANKFORT WITH RIGHT AND TURN RIGHT NAMAHADI STREET ENTER INTO APPROVED TAXI RANK IN FRANKFORT AND RETURN USING THE SAME ROUTE.

12.15 NEWCASTLE TO VREDEFROM.

NEWCASTLE TAXI RANK EXIT WITH VOLKTREKKER STREET TURN LEFT TO 34 KIRKLAND STREET TURN LEFT TO 31 ALLEN STREET AND TURN LEFT TO VREDE AND TURN RIGHT TO R543 TURN LEFT WITH KERK STREET AND TURN RIGHT WITH CILLERS STREET TO APPROVED VREDE TAXI RANK AND RETURN USING THE SAME ROUTE.

12.16 FROM NEWCASTLE TAXI RANK EXIT VOLTREKKER STREET TURN LEFT TO 34 KIRK STREET TURN LEFT TO31 ALLEN STREET AND TURN LEFT TO ROAD R34 TO MEMEL TURN RIGHT WITH EELIFEES STREET TO APPROVED MEMELSDORP TAXI RANK AND RETURN USING THE SAME ROUTE.

12.17 | FROM NEWCASTLE TO WITBANK

FROM NEWCASTLE TAXI RANK EXIT WITH VOLTREKKER STREET AND TURN LEFT TO 34 KIRKLAND STREET AND TURN LEFT INTO 31 ALLEN STREET ENTER VOLKRUST WITH LAINGSNEK STREET TO AMESFOORT N11 ENTER WITH SCHEOING STREET TURN LEFT TO SYBRAND VAN NIE KERK STREET R39 TO MARGEZON ENTER WITH R39 TURN RIGHT TO R17 TURN LEFT TO R39 TO BETHAL ENTER WITH R545 CHURCH STREET TURN RIGHT WITH CLER STREET TURN LEFT WITH R545 TURN LEFT TO PROVINCIAL ROAD TO WITBANK ENTER WITH PROVINCIAL STREET TURN RIGHT TO VOLKTREKER STREET TURN LEFT TO EADIE STREET IN WITBANK TO APPROVED WITBANK TAXI RANK AND RETURN.

12.18 FROM NEWCASTLE TAXI RANK ENTER TERMINUS STREET, TURN RIGHT AT VOORTREKKER STREET, TURN LEFT INTO ALLEN STREET PROCEED STRAIGHT. TURN LEFT AT KIRKLAND STREET, TURN LEFT INTO ALLEN STREET PROCEED STRAIGHT, TURN LEFT NEAR RTI OFFICE ROAD PROCEED STRAIGHT TO CHARLESTOWN ENTER LANGS NEL STREET AT VOLKRUST PROCEED STRAIGHT, TURN RIGHT AT DE KOCK STREET INTO R543, PROCEED STRAIGHT TO VUKUZAKHE TOWN SHIP PROCEED ALONG R543 ENTER VAN REBECK STREET AT WAKKERSTROOM, TURN LEFT AT KRUGER STREET PROCEED STRAIGHT THROUGH WAKKERSTROOM ENTER R54 PROCEED STRAIGHT VIA DUIKERS DORP (MABLOLA)

12.19 NEWCASTLE TO PIET RETIET.

FROM NEWCASTLE TAXI RANK EXIT WITH VOLKTREKKER STREET AND TURN LEFT TO R34 KIRKLAND STREET AND TURN LEFT TO 31 ALLEN STREET AND TURN LEFT VOLKRUST ROAD N11 ROAD TO VOLKRUST WITH LAINGSNEK STREET AND TURN RIGHT TO ROAD R543 TO WAKKERSTROOM TO AMABOLA ENTER WITH R543 TO PIET RETIEF ENTER WITH KRUGER STREET AND TURN WITH WEST END STREET AND TURN LEFT WITH BRAND STREET AND TURN LEFT WITH MARK STREET ENTER INTO APPROVED TAXI RANK IN PIET RETIEF AND RETURN USING THE SAME ROUTE.

12.20 FROM NEWCASTLE TAXI RANK EXIT WITH VOLTREKKER STREET AND TURN LEFT TO R34 KIRKLAND STREET AND TURN LEFT TO 31 ALLEN STREET ENTER TO VOLKRUST WITH LAINGSNEK TO AMEEFOORT N11 ENTER WITH SCHEPING STREET, TURN LEFT TO SYBRANDS VAN NIE KERK STREET R39 TO MARGEZON ENTER WITH R39 TURN RIGHT TO R17, TURN RIGHT TO R39 TO BETHAL TURN LEFT N17 ERMELO ROAD ENTER TO BETHAL SCHWEPING STREET, TURN LEFT TO CHURCH STREET TURN LEFT AND TURN RIGHT TO CLER STREET TO APPROVED TAXI RANK TO BETHAL AND RETURN USING THE SAME ROUTE.

12.21 FROM NEWCASTLE TO ERMELO.

FROM NEWCASTLE TAXI RANK EXIT WITH VOLKTREKKER STREET AND TURN LEFT TO 34 KIRKLAND STREET AND TURN LEFT TO 31 ALLEN STREET AND TURN LEFT TO JOIN N11 ROAD TO VOLKRUST ENTER TO VOLKRUST WITH LAINGSNEK STREET AREMESFORT ENTER WITH N11 ROAD TO ERMELO WITH KIRK STREET AND TURN RIGHT TO JOUBERT STREET AND TURN LEFT TO ENNIS STREET AND TURN RIGHT TO NAUDE STREET TO APPROVED ERMELO TAXI RANK AND RETURN USING THE SAME ROUTE

12.22 FROM NEWCASTLE TAXI RANK EXIT WITH VOLTREKER STREET, TURN LEFT TO R34 KIRKLAND STREET AND TURN LEFT TO 31 ALLEN STREET, TURN LEFT TO N11 ROAD VOLKRUST ENTER TO VOLKRUST WITH LAINGNEK STREET, TURN LEFT TO SAREL CILLIERS STREET AND TURN RIGHT INTO APPROVED VOLKRUST TAXI RANK AND RETURN RIGHT WITH LOUWES STREET, TURN RIGHT TO LAINGSNEK STREET RETURNING USING THE SAME ROUTE.



LGKZNG27-2018-OCT

REGION: ALL

12.23 FROM NEWCASTLE TO SECUNDA

FROM NEWCASTLE TAXI RANK EXIT WITH VOLTREK STREET AND TURN LEFT TO R34 KIRKLAND STREET AND TURN LEFT TO 31 ALLEN STREET AND TURN LEFT TO JOIN N11 ROAD TO VOLKRUST ENTER TO VOLKRUST WITH LAINGSNEK STREET AND TURN LEFT TO JOUBERT STREET AND TURN RIGHT TO DANPIENAAR STREET ROAD R23 ENTER TO STANDERTON WITH BOTHA STREET AND TURN RIGHT TO LOMBATH STREET AND TURN LEFT TO BOUMANN STREET R50 AND TURN RIGHT TO ROAD R546 AND TURN RIGHT TO A LUTHULI STREET AND TURN LEFT TO SEOKODIBENG ENTER TO APPROVED SECUNDA TAXI RANK WITH PAUL KRUGER STREET EXIT WITH ETTINNE ROSSEAU RETURNING THE SAME ROUTE.

12.24 NEWCASTLE TO AMERSFOORT.

SAME ROUTE TO NEWCASTLE TAXI RANK.

FROM NEWCASTLE TAXI RANK EXIT WITH TERMINUS STREET TURN LEFT WITH 34 KIRKLAND STREET AND TURN LEFT TO 31 ALLEN STREET AND JOIN N11 ROAD TO VOLKRUST ENTER VOLKRUST WITH LAINGSNEK STREET N11 AMERSFOORT ENTER WITH SCHEDING STREET INTO APPROVED TAXI RANK AND RETURN

12.25 NEWCASTLE TAXI RANK TO NEWCASTLE TOWNLANDS.
FROM TAXI RANK INTO TERMINUS STREET TURN LEFT AT VOORTREKKER STREET TURN LEFT INTO KIRKLAND STREET, TURN LEFT INTO ALLEN STREET, PROCEED STRAIGHT TURN RIGHT AT DRAKENSBURG DRIVE PROCEED STRAIGHT, VIA MONTE VISTA, TURN LEFT INTO AQUAMARINE DRIVE, TURN RIGHT INTO AMETHYST ROAD PROCEED STRAIGHT TURN RIGHT AT DRAKENSBURG DRIVE, TURN LEFT INTO VICTORIA ROAD PROCEED STRAIGHT VIA AMAJUBA LODGE, CHECKERS SHOPPING CENTRE, TURN RIGHT AT ROBOT INTO ALLEN STREET PICK AND DROP TO AND FROM. RETURN WITH

- 12.26 FROM NEWCASTLE TAXI RANK PROCEED STRAIGHT ACROSS TERMINUS STREET TURN LEFT AT KIRKLAND STREET TURN RIGHT AT ALLEN STREET (MAIN STREET) PROCEED STRAIGHT TO ARBOR PARK SUBURB TURN LEFT ENTER N11 ROAD, PROCEED STRAIGHT TURN RIGHT INTO R483 TO OSIZWENI, UTRECHT TURN RIGHT AT UTRECHT ROAD INTERSECTION ENTER R34 ROAD PROCEED STRAIGHT TURN LEFT AT BLOODRIVER ROAD INTERSECTION ENTER R33 AND R34 PROCEED STRAIGHT TO STILWATER BP GARAGE TURN RIGHT AT CROSS ROAD BEFORE REACHING VRYHEID PROCEED ON R34 TO BHEKZULU TOWNSHIP ENTER R69 ROAD TO LOUWSBURG TURN LEFT AT ROAD INTERSECTION ENTER R66 ROAD TO MAGUDU, TURN LEFT ENTER N2 ROAD PROCEED STRAIGHT ENTER PONGOLA TAXI RANK RETURN SAME ROUTE TO NEWCASTLE.
- 12.27 FROM NEWCASTLE TAXI RANK ENTER TERMINUS STREET, TURN LEFT AT VOORTREKKER STREET TURN LEFT KIRKLAND STREET, TURN RIGHT INTO ALLEN STREET PROCEED STRAIGHT TO ARBOR PARK SUBURB, TURN RIGHT INTO N11 ROAD PROCEED STRAIGHT TO BALLENGICH TURN LEFT INTO R621 ROAD TO SKOBARIN SETTLEMENT PROCEED STRAIGHT TURN RIGHT ENTER DANNHAUSER TOWN TURN LEFT TO DANNHAUSER APPROVED TAXI RANK, RETURN WITH SAME ROUTE TO NEWCASTLE.
- 12.28 NEWCASTLE TO UTRECHT.

FROM NEWCASTLE TAXI RANK WITH VOORTREKKER STREET TURN LEFT TO 34 KIRKLAND STREET AND TURN LEFT TO 31 ALLEN STREET AND TURN LEFT TO JOIN N11 ROAD TURN RIGHT TO UTRECHT ROAD AND TURN LEFT TO UTRECHT INTO APPROVED TAXI RANK AND RETURN BACK USING THE SAME ROUTE.

- FROM NEWCASTLE TAXI RANK, PROCEED STRAIGHT ACROSS TERMINUS STREET INTO VOORTREKKER STREET PROCEED STRAIGHT, TURN LEFT AT KIRKLAND STREET, TURN RIGHT AT ALLEN STREET PROCEED STRAIGHT VIA ARBOR PARK SUBURB, TURN LEFT ENTER N11 ROAD PROCEED STRAIGHT, TURN RIGHT INTO P483 VIA OSIZWENI TO UTRECHT, TURN RIGHT AT UTRECHT ROAD INTERSECTION ENTER R34 ROAD PROCEED STRAIGHT, TURN LEFT AT BLOOD RIVER ENTER R33 ROAD AND R34 PROCEED STRAIGHT TO VRYHEID, TURN LEFT AT STILWATER BP GARAGE PROCEED STRAIGHT ENTER R33 ROAD TO PAULPIETERSBURG TURN RIGHT AT KRUGER STREET PROCEED STRAIGHT ENTER PAULPIETERSBURG TAXI RANK. RETURN SAME ROUTE TO NEWCASTLE.
- 12.30 FROM NEWCASTLE TAXI RANK, PROCEED STRAIGHT ACROSS TERMINUS STREET INTO VOORTREKKER STREET PROCEED STRAIGHT, TURN LEFT AT KIRKLAND STREET, TURN RIGHT AT ALLEN STREET PROCEED STRAIGHT VIA ARBOR PARK SUBURB, TURN LEFT ENTER N11 ROAD PROCEED STRAIGHT, TURN RIGHT INTO P483 VIA OSIZWENI TO UTRECHT, TURN RIGHT AT UTRECHT ROAD INTERSECTION ENTER R34 ROAD PROCEED STRAIGHT, TURN LEFT AT BLOOD RIVER ENTER R33 ROAD AND R34 PROCEED STRAIGHT TO VRYHEID, TURN LEFT AT STILWATER BP GARAGE PROCEED STRAIGHT ENTER R33 ROAD TO PAULPIETERSBURG TURN RIGHT AT KRUGER STREET PROCEED STRAIGHT ENTER PAULPIETERSBURG TAXI RANK. RETURN SAME ROUTE TO NEWCASTLE.



LGKZNG27-2018-OCT

REGION: ALL

12.31 FROM NEWCASTLE TAXI RANK EXIT WITH VOLKTREKER STREET TURN LEFT TO R34 KIRKLAND STREET AND TURN LEFT 31 ALLEN STREET AND TURN TO JOIN ROAD N11 TO VOLKRUST TO ENTER VOLKRUST WITH LAINGSNEK STREET AND TURN LEFT TO JOUBERT AND TURN RIGHT TO DANPIENAAR STREET ROAD R23ENTER STANDERTON WITH BOTHA STREET TURN RIGHT TO VRY STREET ENTER TO APPROVED STRANDERTON TAXI RANK EXIT WITH ANDRIES PRETORIUS STREET AND RETURN USING THE SAME ROUTE.

12.32 NEWCASTLE TO WITBANK.

FROM NEWCASTLE TAXI RANK EXIT WITH VOLTREKKER STREET AND TURN LEFT TO 34 KIRKLAND STREET AND TURN LEFT INTO 31 ALLENSTREET ENTER VOLKRUST WITH LAINGSNEK STREET TO AMESFOORT N11 ENTER WITH SCHEOING STREET TURN LEFT TO SYBRAND VAN NIE KERK STREET R39 TO MARGEZON ENTER WITH R39 TURN RIGHT TO R17 TURN LEFT TO R39 TO BETHAL ENTER WITH R545.

12.33 FROM MADADENI CHECKERS LEFT TO BEER WHOLESALE, TURN RIGHT BETWEEN SECTION 5 AND SECTION 2 TURN RIGHT TO MAJUBA COLLEGE PASS MAGISTRATE OFFICE PROCEED TO TURN RIGHT AT INGAGANE RIVER PROCEED TO MATUKUZA ROBOT PROCEED STRAIGHT TO RAILWAY STATION KARBOCHEM, TURN LEFT ENTER ROAD N11 AND TURN RIGHT INTO ALLEN STREET TO NEWCASTLE LEFT R34 RIGHT R103 RIGHT N3 RIGHT M2 NORTH LEFT TO RAILWAY STREET GERMISTON TAXI RANK AND RETURN.

12.34 MADADENI TO NEWCASTLE.

FROM KWAHOFINA ECANAN SECTION NEW SETTLEMENT HOUSING AND THE RIVERSIDE PROCEED STRAIGHT ON ROAD BETWEEN SECTION 3 AND RIVERSIDE HOUSING AT FOUR WAY STOP PROCEED STRAIGHT VIA METHODIST CHURCH VIA SECTION 1 CLINIC AND TAXI RANK, TURN RIGHT AT SECTION 1 RANK PROCEED STRAIGHT, TURN LEFT AT KWAMAVUSO CORNER HOUSE PROCEED STRAIGHT, TURN LEFT AT LUTHERAN CHURCH PROCEED STRAIGHT, TURN RIGHT EMBONGOLWENI CHURCH, VIA BP GARAGE, VIA AMAJUBA DISTRICT OFFICE IKHWEZI SECTION AND VIA SAPS STATION MADADENI AT ROBOT, TURN RIGHT TO INGAGANE INTERSECTION, TURN RIGHT AT THE ROBOT CROSSING INGAGANE RIVER VIA RAILWAY STATION MATUKUSA NEW TOWNSHIP AT KEYWAY MOTORS (MATUKUSA) ROBOT PROCEED STRAIGHT VIA RAILWAY STATION KARBOCHEM, TURN LEFT ENTER ROAD N11 AND TURN RIGHT INTO ALLEN STREET TO NEWCASTLE, VIA ARBOR PARK TOWN HOUSES, PROCEED ON ALLEN STREET ENTER NEWCASTLE, TURN LEFT AT KIRKLAND STREET, TURN RIGHT AT VOORTREKKER STREET PROCEED STRAIGHT ACROSS TERMINUS STREET TAXI RANK. RETURN WITH THE SAME ROUTE TO MADADENI TOWNSHIP.

OF

TURN RIGHT AT KEYWAY MOTORS ROBOT INTO ALBERT WESSELS ROAD VIA EMABHODINI NEWCASTLE TEXTILE INDUSTRIES AND HEAVY ENGINEERING INDUSTRY. PROCEED STRAIGHT VIA ENGINE GARAGE. VIA FOUR WAY STOP PROCEED STRAIGHT, TURN RIGHT AT ROBOT VIA KARDBRO TESTING STATION, TURN RIGHT ENTER HARDWICK STREET, TURN LEFT AT KINGS HOTEL INTO HARDING STREET PROCEED STRAIGHT, TURN RIGHT AT BP GARAGE AND BRAD LOWS FURNISHERS, INTO ALLEN STREET PROCEED STRAIGHT, TURN LEFT AT KIRKLAND STREET, TURN RIGHT INTO VOORTREKKER STREET PROCEED STRAIGHT ACROSS TERMINUS STREET ENTER NEWCASTLE APPROVED TAXI RANK. RETURN WITH SAME ROUTE TO MADADENI TOWNSHIP.

12.35 FROM MADADENI LIBRARY AND COMMUNITY HALL, TURN LEFT INTO BEER WHOLESALE, TURN RIGHT AT ROBOT, AND PROCEED TO AMAJUBA COLLEGE, MAGISTRATE OFFICE. OR FROM MADADENI LIBRARY, TURN RIGHT TO ROAD INTERSECTION BETWEEN SECTION 2 AND 3, TURN LEFT TO KWASBALI TAVERN (BETWEEN 2 AND 3), TURN LEFT METHODIST CHURCH, PROCEED TO SECTION 1 CLINIC, KHUZANI SHOPPING CENTRE, PROCEED STRAIGHT TO BP GARAGE, AMAJUBA DISTRICT MUNICIPALITY OFFICE, IKHWEZI SECTION/POLICE STATION, TURN RIGHT AT ROBOT, TURN RIGHT TO INGAGANE ROAD INTERSECTION. TURN RIGHT AT THE ROBOT CROSSING INGAGANE RIVER TO MATUKUSA NEW TOWNSHIP AT KEYWAY MOTORS (MATUKUSA) ROBOT PROCEED STRAIGHT TO RAILWAY STATION KARBOCHEM. TURN LEFT ENTER ROAD N11 AND RIGHT INTO ALLEN STREET TO NEWCASTLE INTO ARBOR PARK TOWN HOUSES, PROCEED ON ALLEN STREET ENTER NEWCASTLE. TURN LEFT AT KIRKLAND STREET, TURN RIGHT AT VOORTREKKER STREET PROCEED ACROSS TERMINUS STREET ENTER APPROVED NEWCASTLE TAXI RANK. RETURN WITH THE SAME ROUTE TO MADADENI TOWNSHIP



LGKZNG27-2018-OCT

REGION: ALL

12.36 FROM MADADENI HIGH SCHOOL, TURN RIGHT AT EMATSHENI AMHLOPHE TO ENYOKENI SECTION 3, TURN LEFT VODACOM CONTAINERS TO BHEKUKUPHIWA RESTAURANT, LEFT AT EHASHINI STOP TO ST JOHN CHURCH, TURN RIGHT TOWARDS SHOPRITE CENTRE, RIGHT AT CLINIC NO.7, TO KWASBALI TAVERN, TURN LEFT AT METHODIST CHURCH, TO CLINIC NO.1 AT SECTION 1 TO SECTION1, TURN LEFT AT BP GARAGE, TO AMAJUBA MUNICIPALITY OFFICE, INTO IKHWEZI SECTION, TO MADADENI POLICE STATION, TURN RIGHT AT ROBOT, RIGHT AT INGAGANE INTERSECTION ROBOT, ENTER ROAD 0483 FROM UTRECHT, OSIZWENI TO NEWCASTLE, TURN RIGHT AT KEYWAY MOTORS TO EMABHODI, PROTECTION SERVICE TURN ENTER RIGHT ALLEN STREET AT KEYWAY MOTORS PROCEED STRAIGHT, INTO RAILWAY STATION, KARBOCHEM OFF-RAMP TURN LEFT ENTER N11, TURN RIGHT AT ALLEN STREET TO NEWCASTLE, PROCEED ON ALLEN STREET, TURN LEFT AT KIRKLAND STREET, TURN RIGHT AT VOORTREKKER STREET, PROCEED ACROSS TERMINUS STREET ENTER APPROVED NEWCASTLE TAXI RANK. RETURN WITH SAME ROUTE TO MADADENI TOWNSHIP

.ALTERNATE: ROUTE

STARTING POINT SAME AS ABOVE BUT AT KEYWAY MOTORS PROCEED STRAIGHT, TO RAILWAY STATION, TO KARBOCHEM OFF-RAMP, TURN LEFT ENTER N11, TURN RIGHT AT ALLEN STREET TO NEWCASTLE, PROCEED STRAIGHT INTO ARBOR PARK SUBURBS PROCEED ALONG TERMINUS STREET ENTER NEWCASTLE APPROVED TAXI RANK. RETURN SAME ROUTE TO MADADENI TOWNSHIP.

- 12.37 FROM ZENZELE SHOPPING CENTRE, TURN RIGHT AT MADADENI HOSPITAL, TURN LEFT AT THOKOZA SHOPPING CENTRE, TURN RIGHT AT SCHOOL FOR DEAF, TURN LEFT CLINIC NO.5, SECTION5, VIA NTOBEKO L. P. SCHOOL, TURN LEFT OR RIGHT AMAJUBA COLLEGE, VIA MAGISTRATE OFFICE, VIA POLICE STATION, TURN RIGHT TO INGAGANE INTERSECTION, TURN RIGHT AT THE ROBOT CROSSING INGAGANE RIVER, VIA MATUKUSA NEW TOWNSHIP. AT KEWAY MOTORS (MATUKUSA) ROBOT TURN RIGHT AT INTERSECTION BETWEEN 5 AND 2 TOWARDS BEER WHOLESALE, TURN LEFT AT ROBOT, PROCEED. TURN LEFT AT CLINIC 3 SECTION 3 VIA KWASIBALI TAVERN, TURN LEFT AT METHODIST, VIA SECTION I, VIA AMAJUBA DISTRICT OFFICE, VIA KHUZANI SHOPPING CENTER, LEFT AT BP GARAGE, VIA MAGISTRATE VIA AMAJUBA DISTRICT, VIA IKHWEZI SECTION, TURN RIGHT AT MADADENI POLICE STATION ROBOT, PROCEED STRAIGHT TURN RIGHT INTO P483 ROAD TO MATUKUSA NEW SETTLEMENT (PICK AND DROP) PROCEED STRAIGHT, TURN AT KEWAY MOTORS INTO ASIPHEPHE ROAD PROCEED STRAIGHT ENTER ALBERT WESSELS DRIVE TO NEWCASTLE TEXTILE INDUSTRIES OFFLOAD AND LOAD ALL AROUND TEXTILE INDUSTRIES OR RETURN WITH SAME ROUTE TO MADADENI APPROVED TAXI RANK. PROCEED TURN LEFT AT CLINIC 3 SECTION 3 VIA KWASBALI TAVERN, LEFT AT METHODIST, VIA SECTION 1, VIA AMAJUBA DISTRICT OFFICE, VIA KHUZANI SHOPPING CENTER, LEFT AT BP GARAGE VIA MAGISTRATES OFFICE VIA AMAJUBA DISTRICT VIA IKHWEZI SECTION, RIGHT AT MADADENI POLICE STATION ROBOT, PROCEED TO NEWCASTLE OR RETURN WITH SAME ROUTE TO APPROVED CHECKERS TAXI RANK.
- 12.38 FROM BREWERY (SORGHUM BEER) TOWN MILES TAVERN (KWAMSIMANGO), TURN LEFT AT BREWERY, VIA ITHALA INDUSTRIAL SITE AT SECTION 6, TURN RIGHT ACROSS ROAD MOYOMUHLE TAXI RANK, TURN RIGHT AT KWADLAMINI CORNER HOUSE BETWEEN HOSPITAL AND SECTION 6, PROCEED STRAIGHT, TURN LEFT ZENZELE SHOPPING CENTER AT SECTION 5, PROCEED BETWEEN SECTION5 AND MADADENI HOSPITAL. TURN RIGHT AT ROAD INTERSECTION SHORT HOMES. VIA CRIPPLE CENTRE VIA EDUCATION (OFFICE CIRCUIT OFFICE) ROAD BETWEEN SECTION 5 OPENING VELD, VIA AMAJUBA TECHNOLOGY CENTRE, LEFT ENTER ROAD FROM OLD KZT DEPOT, BEER WHOLESALER, VIA AMAJUBA COLLEGE, VIA MAGISTRATE OFFICE PROCEED STRAIGHT TO INGAGANE RIVER, VIA MATUKUSA NEW TOWNSHIP. AT KEWAY MOTORS (MATUKUSA) ROBOT PROCEED STRAIGHT VIA RAILWAY STATION, KARBOCHEM, TURN LEFT ENTER ROAD N11 AND RETURN RIGHT INTO ALLEN STREET TO NEWCASTLE, VIA ARBOR PARK TOWN HOUSES, PROCEED ON ALLEN STREET ENTER NEWCASTLE, TURN LEFT AT KIRKLAND STREET, TURN RIGHT AT VOORTREKKER STREET, PROCEED ACROSS TERMINUS ENTER APPROVED NEWCASTLE TAXI RANK. RETURN WITH SAME ROUTE TO MADADENI TOWNSHIP.
- 12.39 FROM N SECTION TAXI RANK KWANYEMBE, TURN RIGHT ENTER P SECTION ENTER ROAD FROM P1 STOP, VIA POST BOX, TURN LEFT AT STAFFORD CLINIC OR RIGHT. TURN RIGHT ENTER M SECTION. TURN RIGHT AT ROAD INTERSECTION VIA DEDANGIFUNDE HIGH SCHOOL, TURN LEFT MUZIKAYISE JUNIOR PRIMARY, TURN RIGHT ENTER L SECTION STRAIGHT TURN LEFT ON ROAD BETWEEN SECTION 7 AND SECTION 6 TO MADADENI BREWERY VIA VIRGINIA SUPERMARKET, VIA MADADENI LIGHT INDUSTRIES, VIA BINDA HARDWARE MOYOMUHLE TAXI RANK AND COMMUNITY CENTRE. AT ROBOT TURN RIGHT ENTER MAIN ROAD P483 FROM NEWCASTLE TO OSIZWENI, BUFFALO FLATS AND UTRECHT TO NEWCASTLE AT INGAGANE ROBOT CROSS-OVER INGAGANE RIVER TURN LEFT AT KEYWAY MOTORS ROBOT INTO ASIPHEPHE ROAD ENTER ALBERT WESSELS ROAD. VIA LIGHT AND TEXTILE INDUSTRIES EMABHODINI TO NEWCASTLE VIA PROTECTION SERVICE TURN RIGHT ALLEN STREET PROCEED TURN LEFT AT KIRKLAND STREET, TURN RIGHT AT VOORTREKKER STREET PROCEED ACROSS TERMINUS STREET, ENTER APPROVED NEWCASTLE TAXI RANK. RETURN WITH SAME ROUTE TO MADADAENI TOWNSHIP.



ALTERNATIVE ROUTE

GAZETTE

LGKZNG27-2018-OCT

REGION: ALL

12.40 FROM R-SECTION TAXI RANK R826 HOUSE RIGHT, ENTER ROAD BETWEEN R-SECTION AND SECTION 6, TURN LEFT RASTA PAZZA SHOP, STRAIGHT, VIA ZENZELE SHOPPING COMPLEX, VIA MADADENI HOSPITAL, TURN RIGHT AT INTERSECTION, VIA CRIPPLE CENTRE AND VIA CIRCUIT OFFICE, VIA AMAJUBA TECHNOLOGY CENTRE, TURN LEFT ENTER SECTION 2, VIA AMAJUBA COLLEGE, VIA MAGISTRATES OFFICES AND MADADENI POLICE SERVICE, TURN LEFT AT INGAGANE INTERSECTION ROBOT ROAD 483, VIA MATUKUSA NEW SETTLEMENT, AT AMATUKUSA ROBOT, TURN RIGHT INTO ASIPHEPHE ROAD, PROCEED STRAIGHT ENTER ALBERT WESSELS ROAD, VIA EMABHODINI TEXTILE AND LIGHT INDUSTRIES.

FROM EGESINI SECTION 7 R VIA KHULAKAHLE CRÈCHE, VIA MCEBOWOLWAZI PRIMARY SCHOOL, TURN RIGHT AT MCEBOWOLWAZI PRIMARY SCHOOL, TURN LEFT AT L POST OFFICE BOX, TURN LEFT AT HOUSE L597, TURN RIGHT AT MAZULU HIGH SCHOOL, TURN LEFT AT ZENZELE SUPERMARKET, VIA MADADENI HOSPITAL, TURN RIGHT AT ROAD INTERSECTION, VIA CRIPPLE CENTRE, VIA EDUCATION CIRCUIT OFFICE, VIA AMAJUBA TECHNOLOGY, TURN LEFT, ENTER SECTION 2 ROAD, VIA AMAJUBA COLLEGE, VIA MAGISTRATES OFFICE AND SAPS STATION, PROCEED STRAIGHT, VIA IKHWEZI STATION, TURN RIGHT AT ASIPHEPHE ROAD, ENTER ALBERT WESSELS ROAD, VIA AMABHODINI PROCEED STRAIGHT, VIA PROTECTION SERVICES, TURN RIGHT, ENTER ALLEN STREET, PROCEED STRAIGHT, TURN LEFT AT KIRKLAND STREET, TURN RIGHT AT VOORTREKKER STREET, PROCEED ACROSS TERMINAL STREET, ENTER NEWCASTLE APPROVED TAXI RANK AND RETURN WITH SAME ROUTE TO MADADENI SECTION.

LISTER FARM/SIZANANI SCHOOL GRAVEL ROAD, VIA SIZAMOKUHLE PRIMARY, VIA FAMILY PACK STORE, TURN RIGHT STRAIGHT, ACROSS THE THEKU RIVER/BUTHELEZI SHOP 1087, VIA HLONIPHANI REST ON THE RIGHT, ENTER P 1 SECTION (MTN ARIAL) BUHLEBOMSHADO SHOP, TURN LEFT AT MKHULUKHULU STORE, TURN RIGHT AT KUSAKUSA/SOMETHING XM SECTION, VIA EYAKHO COMPLEX GO STRAIGHT VIA EKUPHAKAMENI STORE, TURN LEFT AT LOKOTHWAYO BRICK BLOCKS, TURN RIGHT AT EKHAMDUZE LIQUOR STORE L SECTION, VIA MADODA BUTCHERY AND CAFÉ ENTERPRISE, TURN RIGHT AT MADADENI BREWERY VIA VIRGINIA SUPERMARKET, VIA MADADENI LIGHT TEXTILE INDUSTRIES, VIA BINDA BUILDING MATERIAL SUPPLY STORE, STRAIGHT MOYOMUHLE TAXI RANK VIA COMMUNITY CENTRE. AT ROBOT TURN RIGHT ENTER MAIN ROAD FROM NEWCASTLE TO OSIZWENI UTRECHT- STRAIGHT ACROSS INGAGANE RIVER ROBOT TO THE NEXT ROBOT VIA KEYWAY MOTORS, RETURN RIGHT TO ALBERT WESSELS DRIVE OR STRAIGHT, VIA RAILWAY STATION KARBOCHEM OFF-RAMP, TURN LEFT ENTER N11 ABOUT 1 KILOMETER DRIVE TURN RIGHT INTO ALLEN STREET, VIA ARBOR PARK STRAIGHT INTO TOWN (ALLEN STREET) TURN LEFT AT KIRKLAND STREET, TURN RIGHT AND DRIVE ACROSS STREET ENTER APPROVED NEWCASTLE TAXI RANK.

12.42 MADADENI TO NEWCASTLE.

FROM P1 SECTION 7(P) PROCEED STRAIGHT TO KWAMAKHULUKHULU SUPERMARKET. TURN LEFT AT THE CORNER PROCEED STRAIGHT, TURN RIGHT ENGULUBENI OR KUSAKUSA ENTER M-SECTION 7, VIA EYAKHO SHOPPING COMPLEX PROCEED STRAIGHT VIA EKHAMDUZE STORE, TURN LEFT AT LOKOTHWAYO BRICK & TILE SUPPLY, TURN RIGHT AT EKHAMDUZELIQUOR STORE ENTER L SECTION PROCEED, STRAIGHT TURN RIGHT, AT INTERSECTION, ENTER ROAD BETWEEN SECTION 7 (L0 AND SECTION 6, TURN LEFT PROCEED STRAIGHT, VIA AMAZULU HIGH SCHOOL, TURN LEFT AT EYETHU MOTORS SPARES. PROCEED STRAIGHT ON ROAD BETWEEN MADADENI HOSPITAL AND SECTION 6. TURN LEFT AT ZENZELE SHOPPING CENTRE ENTER ROAD BETWEEN SECTION 5 MADADENI HOSPITAL PROCEED STRAIGHT TURN RIGHT ENTER ROAD SECTION 5 AND OPEN VELD, VIA CRIPPLE CENTRE, VIA CIRCUIT OFFICE, VIA AMAJUBA TECHNOLOGY CENTRE PROCEED STRAIGHT TURN LEFT, VIA AMAJUBA COLLEGE, VIA MAGISTRATES OFFICE, VIA MADADENI POLICE STATION PROCEED STRAIGHT ACROSS ROBOT, TURN RIGHT ON P483 ROAD, TO NEWCASTLE, VIA MATUKUSA NEW SETTLEMENT, TURN RIGHT KEYWAY ROBOT ENTER ASIPHEPHE ROAD PROCEED STRAIGHT ENTER ALBERT WESSELS DRIVE, VIA EMABHODINI PROCEED STRAIGHT VIA ENGINE GARAGE, PROCEED STRAIGHT ACROSS 4 WAY STOP TURN RIGHT AT ROBOT INTO FARADAY STREET, VIA KADBRO VEHICLE TESTING ENTER HARDWICK STREET, TURN OR PROCEED STRAIGHT, VIA VLAM CRESCENT TURN RIGHT AT HARDWICK STREET PROCEED STRAIGHT, TURN LEFT KINGS HOTEL ENTER HARDING STREET PROCEED STRAIGHT, TURN LEFT. ALLEN STREET PROCEED STRAIGHT, TURN LEFT AT KIRKLAND STREET, TURN RIGHT AT VOORTREKKER STREET PROCEED STRAIGHT TERMINUS ENTER APPROVED NEWCASTLE TAXI RANK. RETURN SAME ROUTE TO P1 SECTION7.



LGKZNG27-2018-OCT

REGION: ALL

FROM KWABESTER (TURN OFF TO ISCOR), VIA HOSTEL, VIA EGESINI, RIGHT AT ROAD INTERSECTION, RIGHT AT ZENZELE T-JUNCTION (BETWEEN 4 AND 5), VÍA WALL TO WALL SHOP, VÍA SURGERY, VÍA EZINCWADINI, VIA MAZIBUYE TESTING STATION, LEFT OF RIGHT VIA AMAJUBA COLLEGE, VIA MAGISTRATES OFFICE, VIA POLICE STATION, TURN RIGHT AT INGAGANE INTERSECTION AND ROBOT. AT KEYWAY MOORS PROCEED STRAIGHT VIA RAILWAY STATION, VIA KARBOCHEM, TURN LEFT OR ENTER N11 ROAD, TURN RIGHT AT ALLEN STREET, VIA ARBOR PARK, POLICE STATION/NEWCASTLE HIGH SCHOOL, TURN LEFT AT KIRKLAND STREET, TURN RIGHT AT VOORTREKKER STREET PROCEED ACROSS TERMINUS STREET ENTER APPROVED NEWCASTLE TAXI RANK. RETURN WITH SAME ROUTE TO MADADENI TOWNSHIP OR FROM BESTER STOP T-DISJUNCTION (ISCOR PTY LTD), TURN OFF. TURN LEFT AT EMATSHENI AMHLOPHE PROCEED STRAIGHT VIA OLD KZT DEPOT, VIA WORLD OF PRAISE CHURCH, TURN RIGHT AT T-JUNCTION, TURN LEFT AT ROBOT BEER WHOLESALE, ENTER ROAD BETWEEN SECTION 2 EAST AND SECTION 5 WEST, TURN RIGHT PROCEED ON ROAD, VIA SECTION 5, AMAJUBA COLLEGE, MAGISTRATES OFFICE AND POLICE STATION PROCEED TO INGAGANE T-JUNCTION, TURN RIGHT TO INGAGANE INTERSECTION. AT KEWWAY MOTORS (MATUKUSA) ROBOT PROCEED STRAIGHT VIA RAILWAY STATION KARBOCHEM, TURN LEFT ENTER ROAD 11 AND TURN RIGHT INTO ALLEN STREET TO NEWCASTLE. VIA ARBOR PARK TOWN HOUSES, PROCEED ON ALLEN STREET ENTER NEWCASTLE, TURN LEFT AT KIRKLAND STREET, TURN RIGHT AT VOORTREKKER STREET PROCEED ACROSS TERMINUS STREET ENTER APPROVED NEWCASTLE TAXI RANK. RETURN WITH SAME ROUTE TO MADADENI TOWNSHIP.

12.44 FROM KWAHOFINA CANAN SECTION NEW SETTLEMENT HOUSING AND THE RIVERSIDE PROCEED STRAIGHT ON ROAD BETWEEN SECTION 3 AND RIVERSIDE HOUSING AT FOUR WAY STOP PROCEED STRAIGHT VIA METHODIST CHURCH VIA SECTION 1 CLINIC AND TAXI RANK, TURN RIGHT AT SECTION 1 RANK PROCEED STRAIGHT TURN LEFT AT KWAMAVUSO CORNER HOUSE PROCEED STRAIGHT TURN LEFT AT LUTHERAN CHURCH PROCEED STRAIGHT TURN RIGHT AT EMBONGOLWENI CHURCH, VIA BP GARAGE VIA AMAJUBA DISTRICT OFFICE IKHWEZI SECTION AND VIA SAPS STATION MADADENI AT ROBOT TURN RIGHT TO INGAGANE INTERSECTION, TURN RIGHT AT THE ROBOT CROSSING INGAGANE RIVER VIA MATUKUSA NEW TOWNSHIP AT KEYWAY MOTORS (MASTUKUSA) ROBOT PROCEED STRAIGHT VIA RAILWAY STATION KARBOCHEM, TURN LEFT ENTER ROAD N11 AND TURN RIGHT INTO ALLEN STREET TO NEWCASTLE, VIA ARBOR PARK TOWN HOUSES, PROCEED ON ALLEN STREET ENTER NEWCASTLE, TURN LEFT AT KIRKLAND STREET, TURN RIGHT AT VOORTREKKER STREET PROCEED STRAIGHT ACROSS TERMINUS STREET TAXI RANK RETURN WITH SAME ROUTE TO MADADENI TOWNSHIP.TURN RIGHT AT KEYWAY MOTORS ROBOT INTO ALBERT WESSWLS ROAD VIA EMABHODINI(NEWCASLE TEXTILE INDUSTRIES AND HEAVY ENGINEERING INDUSTRY), PROCEED STRAIGHT ENGEN GARAGE VIA FOUR WAY STOP PROCEED STRAIGHT, TURN RIGHT AT ROBOT VIA KARDBRO TESTING STATION, TURN RIGHT ENTER HARDWICK STREET, TURN LEFT AT KINGS HOTEL INTO HARDING STREET PROCEED STRAIGHT, TURN RIGHT AT BP GARAGE AND BRADROWS FURTHERS, INTO ALLEN STREET PROCEED STRAIGHT, TURN LEFT AT KIRKLANDS STREET, TURN RIGHT INTO VOORTRKKER STREET PROCEED STRAIGHT ACROSS TERMINUS STREET ENTER NEWCASTLE APPROVED TAXI RANK RETURN WITH SAME ROUTE TO MADADENI TOWNSHIP.

12.45 JOBSTOWN / EMASONDEZA ROUTE.

FROM KWADANISA STOP JOBSTOWN, TURN RIGHT ON ROAD D1335, VIA ZUKA TRUST FARM, TURN LEFT JOBSTOWN SCHOOL AND ISIKHALISEZWE S. PRIMARY SCHOOL, PROCEED ACROSS THEKU RIVER, VIA MASKRAAL PROCEED STRAIGHT, ENTER SECTION MADADENI, TURN RIGHT AT ISCOR HOSTEL, VIA ISCOR HOSTEL (INGQAYI HOSTEL) PROCEED STRAIGHT TURN LEFT AT EMATSHENI AMHLOPHE, TURN RIGHT AT CORNER HOUSE KWAMDLALOSE PROCEED STRAIGHT TURN LEFT SHOPRITE CHECKERS ENTER CHECKERS APPROVED TAXI RANK OFF-LOAD AND RETURN WITH SAME ROUTE TO MASONDEZA. ALTERNAIVE ROUTE FROM KWAMDLALOSE CORNER HOUSE PROCEED STRAIGHT VIA CHECKERS SHOPPING CENTER, VIA SECTION 3 CLINIC, TURN RIGHT AT ROAD INTERSECTION PROCEED STRAIGHT VIA KWASIBALI TURN LEFT AT METHODIST CHURCH PROCEED STRAIGHT VIA SECTION 1 TAXI RANK VIA EKHUZANI, VIA EMBONGOLWENI, VIA BP GARAGE, VIA IKHWEZI SECTION, VIA MADADENI POLICE STATION AT THE ROBOT TURN LEFT PROCEED STRAIGHT ENTER MAGISTRATE AND WELFARE OFFICE PARKING AND LOAD / OFFLOAD. RETURN THE SAME ROUTE TO MADADENI CHECKERS.



LGKZNG27-2018-OCT

REGION: ALL

12.46 SIBHASHA (KILBARCHAN).

FROM NEWCASTLE TAXI RANK, TURN LEFT INTO TERMINUS STREET, TURN RIGHT AT VOORTREKKER STREET, TURN LEFT AT KIRKLAND STREET, AND TURN RIGHT AT ALLEN STREET.

ALTERNATIVE

FROM NEWCASTLE TAXI RANK, TURN RIGHT AT TERMINUS STREET, TURN LEFT AT SUTHERLAND STREET, TURN LEFT AT HOSPITAL VIA PROVINCIAL HOSPITAL NEWCASTLE PRISON TURN RIGHT INTO ALLEN STREET, PROCEED TURN RIGHT INTON11 LADYSMITH ROAD, TURN RIGHT TO INDIAN VILLAGE RETURN SAME ROUTE ACROSS N11, LEFT INTO KILBARCHEN VILLAGE, TURN LEFT AT 4TH AVENUE RETURN SAME ROUTE TURN LEFT INTO INGAGANE ROAD, TURN LEFT TO KILBARCHEN GOLF CLUB RETURN SAME ROUTE TURN LEFT, AT BUTHELEZI STREET VIA OLD POWERSTATION. PROCEED STRAIGHT INTO INGAGANE TOWNSHIP TURN LEFT INTO INGAGANE CLUB INTO 3RD AVENUE AT INGAGANE TOWNSHIP OFFICE RETURN WITH SAME ROUTE TO MADADENI.

AI TERNATIVE

ROUTE FROM NEWCASTLE TAXI RANK PROCEED ACROSS TERMINUS STREET, TURN LEFT AT VOORTREKKER STREET, TURN RIGHT AT KIRKLAND STREET, PROCEED STRAIGHT TURN LEFT AT SUTHERLAND STREET VIA PICK N PAY SHOPPING CENTER VIA TECHNIKON SA. TURN LEFT AT HOSPITAL STREET PROCEED STRAIGHT TURN RIGHT ALLEN STREET VIA ARBOR PARK SUBURB, TURN LEFT ENTER N11 TURN RIGHT INTO P483 ROAD TO MADADENI, OSIZWENI AND UTRECHT, TURN RIGHT KARBOCHEM VIA KARBOCHEM PROCEED STRAIGHT VIA ROY POINT CEMETERY, PROCEED STRAIGHT ENTER VEZIBUHLE SETTLEMENT (KNOWN AS EMPONGPONGWENI) RETURN WITH THE SAME ROUTE TO NEWCASTLE APPROVED TAXI RANK. ALTERNATIVE TO ROUTE 11TURN RIGHT TO BALLANGEIGCH AND RETURN AND TURN LEFT TO VEZIBUHLE.

- 12.47 FROM MADADENI SHOPRITE SHOPPING CENTRE TO ALL SECTIONS WITHIN MADADENI TOWNSHIP. PICK AND DROP TO AND FROM AND TURN TO MADADENI SHOPRITE SHOPPING CENTRE.
- 12.48 FROM MADADENI TAXI OWNERS RANK TO POINT WITHIN THE PROVINCE OF KZN ONLY. NO PICKING UP OR SETTING DOWN OF PASSENGERS EN ROUTE.
- 12.49 FROM MADADENI TO OSIZWENI TOWNSHIP FROM MAGISTRATE OFFICE, MADADENI TOWNSHIP, TURN LEFT ENTER ROAD BETWEEN SECTION 2 AND MUNICIPALITY OFFICES. TURN RIGHT AT BP GARAGE PROCEED STRAIGHT VIA IMBONGOLWENI CHURCH, VIA KHUZANI SHOPPING CENTRE VIA METHODIST CHURCH. SECTIONS 1 PROCEED STRAIGHT AT FOUR WAY STOP ON ROAD BETWEEN RIVERSIDE HOUSES AND SECTION 3 TURN RIGHT AT KWAMABOYA. VIA EHASHINI STOP. VIA ST HOHN CHURCH, TURN RIGHT AT CHECKERS SHOPPING CENTER VIA CLINIC SECTION 3, TURN LEFT AT CLINIC, AND PROCEED VIA MADADENI LIBRARY, VIA BEER WHOLESALE DEPORT, VIA MAZIBUYE TESTING STATION. PROCEED STRAIGHT, AT ZENZELE SHOPPING CENTER, TURN RIGHT AND TURN LEFT VIA MADADENI HOSPITAL ROAD BETWEEN SECTION 6 AND MADADENI HOSPITAL, TURN LEFT AT AMAZULU HIGH SCHOOL, TURN RIGHT AT ROAD INTERSECTION (ROAD BETWEEN SECTION 6 AND SECTION7), VIA MADODÁ SHOPPING ENTERPRISE, TURN RIGHT ÀT MADADENI BREWERY VIA MOYOMUHLE TÁXI RANK, TURN LEFT AT THE ROBOT ENTER ROAD TO OSIZWENI AND UTRECHT VIA NINE MILE STOP, VIA BLAAUBOSCH AREA, TURN RIGHT AT EMPANGENI, TURN LEFT ENTER OSIZWENI TOWNSHIP (SOUTH), PROCEED STRAIGHT VIA QHUBIMFUNDO S. P. SCHOOL AND VIA XOLANI HIGH SCHOOL. TURN RIGHT AT KWAMASHU STOP. TURN LEFT AT MPHAZIMA RESTAURANT AND HLANGANANI SHOPPING CENTRE, PROCEED STRAIGHT, TURN RIGHT AT ROAD INTERSECTION VIA OSIZWENI BUSINESS ARE, VIA POST OFFICE (OSIZWENI) AND S.A.P.S. STATION, TURN LEFT PROCEED STRAIGHT TO TOP TANK, TURN LEFT KWAMBHOKO (SAND SUPPLY DEPORT) VIA LONG HOMES HOUSING, TURN RIGHT AT MATSHEKETSHENI SECTION, VIA KWA BOB SHOPPING CENTRE, AND MASKOPHASINI, TURN LEFT AT DEPOT. ON THE THIRD ROAD FROM KHUZANI SHOPPING CENTRE, TURN RIGHT VIA KWAMAKHANYA SHOPPING CENTER, TURN RIGHT AT KWA VILAKAZI CORNER HOUSE, VIA 5 STAR CENTRE AND FIRE STATION OSIZWENI, AND TURN RIGHT AT T.V. LIQUOR STORE. PROCEED STRAIGHT VIA KAKALASPAN AREA (RURAL AREA) VIA MILLENNIUM CASH STORE. EMPOMPINI RETURN SAME ROUTE TO MADADENI TOWNSHIP
- 12.50 FROM NEWCASTLE TAXI RANK EXIT WITH VORTREKKER AND TURN LEFT 34 KIRKLAND STREET AND TURN LEFT TO 31 ALLEN STREET AND TURN LEFT TO MEMEL ROAD R34 AND TURN LEFT ON THE GRAVEL ROAD R722 AND TURN RIGHT R N5 AND TURN RIGHT TO MAPOI STREET AND LEFT TO QWAQWA TAXI RANK AND RETURN USING THE SAME ROUTE.



LGKZNG27-2018-OCT

REGION: ALL

12.51 NQUTHU TO LADYSMITH

FROM NQUTHU TAXI RANK, INTO AND ALONG P36/1 (R68), LEFT INTO R33 TO DUNDEE, PASSING THROUGH DUNDEE ALONG VICTORIA STREET, INTO KAREL LANDMAN STREET, JOINING R68 AND PROCEED ALONG R68, BYPASSING GLENCOE, LEFT INTO ALONG N11-2 TO LADYSMITH. AT THE FIRST ROBOT, TURN LEFT INTO ILLING ROAD, AND PROCEEDS TO ILLING ROAD TAXI RANK AND RETURN ALONG THE FORWARDS ROUTE IN REVERSE

12.52 MADADENI TO NEWCASTLE MALL.

FROM MADADENI TOWNSHIP IN SECTION 7 ALONG BHUNGANE ROAD PROCEED TO MBALENHLE TRADING STORE, AND RETURN ALONG BHUNGANE STREET, RIGHT TO MP 1, PICK AND DROP, RIGHT TO MP1 STREET, PICK AND DROP, LEFT TO UNNAMED STREET, PICK UP PASSENGERS, RIGHT TO MM1 STREET, PICK UP PASSENGERS, RIGHT TO UNNAMED STREET PICK UP PASSENGERS, RIGHT TO UNNAMED STREET, PICK UP PASSENGERS, RIGHT TO UNNAMED STREET, PICK UP PASSENGERS, RIGHT TO APARINCE MANGOSUTHU BUTHELEZI ROAD, LEFT TO PRINCE SHINGANGE ROAD, PICK UP PASSENGERS, RIGHT TO NKOSI BHAMBATHA ROAD, LEFT TO DR. F MDLALOSE STREET, LEFT TO AMAJUBA ROAD, PASS BP PETROL STATION, PASS AMAJUBA DISTRICT MUNICIPALITY OFFICES, RIGHT TO DR. MANDELA ROAD, RIGHT TO P483, PASS KWAMATHUKUZA, PICK AND DROP, LEFT TO N11, RIGHT TO ALLEN STREET, LEFT TO OAK STREET, LEFT TO NEWCASFLE MALL RAXI RANK AND RETURN ON THE SAME ROUTE TO MADADENI.



LGKZNG27-2018-OCT

REGION: ALL

1) **Application Number: APP0103833**

Applicant: NB NGWENYA 3) ID NO. 6405315430087

Association: ESTCOURT DISTRICT TAXI ASSOCIATION

5) Existing Licence Holder: NOT APPLICABLE

ID NO. NOT APPLICABLE

Type of application: NEW OPERATING LICENCE

Vehicle Type: MINIBUS 9) 11) Region: UTHUKELA

2) Gazette Number: LGKZNG27-2018-OCT

4) Applicant Address: P.O BOX 947 MOOI RIVER 3310

6) **Existing Licence Holder Address:** NOT APPLICABLE

Operating Licence Number: NOTAVAILABLE

10) 1 X 13 (SEATED) + 0 (STANDING)

12.1 15. ESCOURT TO DURBAN

FROM APPROVED TAXI RANK IN ESCOURT INTO ALEXANDRA STREET INTO ALBERT STREET, INTO DRUMMOND ROAD, INTO LORNE STREET, INTO R103, INTO N3, TURN LEFT INTO OLD DUTCH ROAD, TURN RIGHT INTO MARKET ROAD, TOWARDS WILLIAMS ROAD TURN RIGHT BEHIND ENGLISH MARKET COMPLEX, TO WARWICK AVENUE, INTO UNIVERSITY LANE, TURN RIGHT TO UNIVERSITY PARK TAXI RANK.

8)

NO LOADING PASSENGERS ALONG THE WAY, OFFLOADING PASSENGERS AT RANK NO. 233 LOADING AND RETURN AS PER ROUTE 15.2.

15.1 ALTERNATIVE ROUTE

ON LEAVING THE N3, TURN LEFT TO BEREA SOUTH, TURN RIGHT INTO BOTANIC GARDENS, INTO BEREA ROAD, AND PROCEED ALONG BEREA ROAD, TURN LEFT TO UNIVERSITY PARK TAXI RANK, OFFLOADING PASSENGERS AT RANK NO 233.

15.2 RETURN JOURNEY

DEPART FROM RANK NO. 233, TURN RIGHT INTO WILLIS ROAD, TURN LEFT TO WARWICK AVENUE, TURN LEFT INTO COMMONAGE ROAD, INTO THE N3 AND PROCEED DIRECT INTO ESCOURT, ENTERING ALONG R103, AND THE REMAINDER OF THE FORWARD ROUTE IN REVERSE.



LGKZNG27-2018-OCT

REGION: ALL

1) Application Number: APP0103904

 Applicant: JM NDLOVU ID NO. 6911115529085

Association: CLERMONT AND KWADABEKA TAXI

OWNERS ASS.

5) Existing Licence Holder: NOT APPLICABLE

ID NO. NOT APPLICABLE

2) Gazette Number: LGKZNG27-2018-OCT

4) Applicant Address: 54 4RD AVENUE CLERMONT CLERNAVILLE KWA-ZULU NATAL

6) Existing Licence Holder Address:

NOT APPLICABLE

7) Type of application: NEW OPERATING LICENCE

9) Vehicle Type: MINIBUS TAXI

11) Region: DURBAN WEST

8) Operating Licence Number: 1301536

10) 1 X 9-16 (SEATED) + 0 (STANDING)

12.1 | CLERMONT TO WESTMEAD

FROM CLERMONT TAXI RANK TURN INTO CLERMONT ROAD JOIN POSSELT ROAD JOIN SHEPSTONE ROAD, TURN RIGHT INTO CROMPTON STREET, TURN RIGHT INTO LAUGHT STREET, TURN LEFT INTO GLENUGIE ROAD, TURN LEFT INTO OLD MAIN ROAD, JOIN RICHMOND ROAD, TURN RIGHT INTO TRAFFORD ROAD JOIN GOODWOOD ROAD, TURN LEFT INTO MAHOGANY ROAD A TO A DESIGNATED TAXI STOP AND RETURN ALONG THE SAME ROUTE TO CLERMONT TAXI RANK.

FROM CLERMONT TAXI RANK TURN RIGHT INTO CLERMONT ROAD JOIN POSSELT ROAD JOIN SHEPSTONE ROAD, TURN RIGHT INTO CROMPTON STREET, TURN RIGHT INTO LAUTH STREET, TURN LEFT INTO GLENUGIE ROAD, TURN RIGHT INTO OLD MAIN ROAD JOIN RICHMOND ROAD, TURN RIGHT INTO TRAFFORD ROAD JOIN HILLCLIMB ROAD TO MONZA TO A DESIGNATED TAXI STOP AND RETURN TO CLERMONT TAXI RANK ALONG THE SAME ROUTE.

FROM CLERMONT TAXI RANK TURN RIGHT INTO CLERMONT ROAD JOIN POSSELT ROAD SHEPSTONE ROAD, TURN RIGHT INTO CROMPTON STREET, TURN RIGHT INTO LAUTH STREET, TURN LEFT INTO GLENUGIE ROAD TURN RIGHT INTO OLD MAIN ROAD JOIN RICHMOND ROAD, TURN RIGHT INTO ALEXANDER ROAD, TURN LEFT TO MALCOLM ROAD, TURN RIGHT INTO CIRCUIT ROAD, TURN RIGHT INTO CLARK ROAD, TURN LEFT INTO ALEXANDER ROAD TO A DESIGNATED TAXI STOP AND RETURN ALONG THE SAME ROUTE TO CLERMONT TAXI RANK.

12.2 CONDITIONS

GENERAL CONDITIONS APPLICABLE TO ALL ROUTES:

1).PASSENGERS MAY BE PICKED UP AND/OR SET DOWN ONLY AT DESIGNATED TAXI RANKS OR TAXI STOPS,WHICH SHALL EXCLUDE BUS STOPS.

2) ON THE INBOUND TRIP TO DURBAN, NO PASSENGERS MAY BE PICKED UPEN ROUTE FROM ENTERING THE N3, UNTIL REACHING UNIVERSITY AVENUE TAXI RANK NO.231

3) ON THE TRIP TO MOLWENI WYEBANK, NO PASSENGERS MAY BE SET DOWN UNTIL REACHING M13.
4) ENTRY OR RANKING ON PRIVATE PROPERTY IS NOT PERMITTED WITHOUT THE WRITTEN
PERMISSION OF THE LANDLORD, A COPY OF WHICH MUST BE SUPPLIED TO THE BOARD.
5) WITHOUT HAVING ENTERED INTO AN AGREEMENT WITH OTHER OPERATORS ON A COMMON
ROUTE, AS CONTEMPLATED BY SECTION 88(2) OF ACT 2000, THE PICKING UP OR SETTING OF
PASSENGERS ON SUCH AGREEMENT MUST BE SUPPLIED TO THE BOARD.

6) AT RANKS, WHETHER ON-STREET OR OFF-STREET, ONLY THE TAXIS THAT CAN BE ACCOMADATED IN THE DEMARCATED AREA MAY OCCUPY THE RANK. EXCESS VEHICLES MUST HOLD ELSEWHERE. 7) RANK PERMITS OR LETTERS OF AUTHORITY MUST BE PRODUCED IN RESPECT OF ALL RANKS IN MUNICIPAL AREAS, IN PARTICULAR MAJOR TOWNS AND CITIES AND IN PARTICULAR INTERPROVINCIAL DESTINATIONS.

8) THE ALLOCATION OF ANY ROUTE OR PORTION OF ROUTE IS SUBJECT TO THE CONDITION THAT IT HAS BEEN APPROVED AND ALLOCATED IN GOOD FAITH AND THAT SUCH ROUTE WILL BE INVALID SHOULD IT TRANSPIRE THAT THE ROUTE OR PORTION THERE OF WILL, OR HAS CAUSED CONFLICT DUE TO IT HAVING BEEN APPROVED BASED ON INCORRECT OR FALSE INFORMATION SUPPLIED TO THE BOARD OR AS RESULT OF AN ERROR.IN SUCH INSTANCE THE OPERATING LICENCE MUST BE RETURNED TO THE BOARD FOR CORRECTION.

9) THE VEHICLE MUST BE COVERED BY MOTOR VEHICLE INSURANCE AS WELL AS PERSONAL LIABILITY INSURANCE.



LGKZNG27-2018-OCT

REGION: ALL

12.3 CLERMONT TO DURBAN AND RETURN

FROM CLERMONT TAXI RANK TURN RIGHT INTO CLERMONT ROAD, JOIN POSSELT ROAD, TURN LEFT INTO OTTO VOLEK ROAD JOIN STAPLETON ROAD, TURN RIGHT INTO M13 JOIN N3, WESTERN FREE WAY, TURN RIGHT INTO GREY STREET, TURN LEFT INTO WEST STREET, TURN LEFT INTO ALIWAL STREET, TURN LEFT INTO PINE STREET, TURN RIGHT INTO RUSSELL STREET, TURN LEFT INTO LEOPOLD STREET, JOIN MARKET STREET, UNIVERSITY AVENUE TURN RIGHT INTO RANK NO.231 WARWICK AVENUE AND RETURN WITH WARWICK AVENUE, TURN LEFT INTO CANNONGATE ROAD ONTO N3 OFF RAMP AND USE SAME ROUTE TO CLERMONT TAXI RANK.

12.4 CLERMONT TO PINETOWN AND RETURN.

9.A. FROM CLERMONT TAXI RANK TURN RIGHT INTO CLERMONT ROAD JOIN POSSELT ROAD JOIN SHEPSTONE ROAD, TURN RIGHT INTO CROMPTON STREET, TURN RIGHT INTO UNION LANE, TURN LEFT INTO GLENUGIE ROAD JOIN MOODIE STREET, TURN RIGHT INTO HILL STREET INTO HILL STREET TAXI RANK.

RETURN.

FROM HILL STREET TURN LEFT INTO MOODIE STREET JOIN GLENUGIE ROAD, TURN RIGHT INTO LAUTH STREET, TURN LEFT INTO CROMPTON STREET, TURN LEFT INTO SHEPSTONE ROAD JOIN POSSELT ROAD JOIN CLERMONT ROAD TURN RIGHT INTO NORTH ROAD TO CLERMONT TAXI RANK.

- 12.5 CLERMONT TO DURBAN AND RETURN FROM CLERMONT TAXI RANK TURN RIGHT INTO CLERMONT ROAD TURN LEFT INTO OTTO VOLEK ROAD JOIN STAPLETON ROAD, TURN RIGHT INTO M13 JOIN N3, WESTERN FREE WAY TURN RIGHT INTO GREY STREET TURN LEFT INTO WEST STREET TURN LEFT INTO ALIWAL STREET TURN LEFT INTO PINE STREET, TURN RIGHT INTO RUSSEL STREET, TURN LEFT INTO LEOPOLD, JOIN MARKET STREET, UNIVERSITY AVENUE TURN RIGHT INTO RANK NO. 231 WARWICK AVENUE AND RETURN WITH WARWICK AVENUE TURN LEFT INTO CANNONGATE ROAD INTO N3 OFF RAMP AND USE SAME ROUTE TO CLERMONT TAXI RANK.
- 12.6 KWA-DABEKA A TO DURBAN AND RETURN FROM KWA-DABEKA A TAXI RANK, PASSING KK HOSTEL TURN LEFT INTO NORTH ROAD, TURN RIGHT INTO 3RD AVENUE JOIN DINKELMAN ROAD, JOINING OTTO VOLEK ROAD, JOIN STAPLETON ROAD, JOIN M13, JOIN N3 TURN RIGHT INTO WESTERN FREEWAY, TURN RIGHT INTO GREY STREET TURN LEFT INTO WEST STREET, TURN LEFT INTO ALIWAL STREET, TURN LEFT INTO PINE STREET, TURN RIGHT INTO RUSSEL STREET, TURN LEFT INTO LEOPOLD STREET, TO CITY MARKET, UNIVERSITY AVENUE TURN RIGHT INTO RANK NO. 231 WARWICK AVENUE AND RETURN WITH WARWICK AVENUE TURN LEFT INTO CANNONGATE ROAD ALONG N3 OFF RAMP AND USING THE SAME ROUTE IN THE OPPOSITE DIRECTION AND PROCEED TO KWA-DABEKA "A" TAXI RANK.
- 12.7 FROM KWA-DABEKA A TAXI RANK, PASSING KK HOSTEL TURN LEFT INTO NORTH ROAD, TURN RIGHT INTO 3RD AVENUE JOIN DINKELMAN ROAD, JOINING OTTO VOLEK ROAD, JOIN STAPLETON ROAD, JOIN M13, JOIN N3 TURN RIGHT INTO WESTERN FREEWAY, TURN RIGHT INTO GREY STREET TURN LEFT INTO WEST STREET, TURN LEFT INTO ALIWAL STREET, TURN LEFT INTO PINE STREET, TURN RIGHT INTO RUSSEL STREET, TURN LEFT INTO LEOPOLD STREET, TO CITY MARKET, UNIVERSITY AVENUE TURN RIGHT INTO RANK NO. 231 WARWICK AVENUE AND RETURN WITH WARWICK AVENUE TURN LEFT INTO CANNONGATE ROAD ALONG N3 OFF RAMP AND USING THE SAME ROUTE IN THE OPPOSITE DIRECTION AND PROCEED TO KWA-DABEKA "A" TAXI RANK.
- 12.8 BKK HOSTEL TO DURBAN

FROM KK TAXI RANK TURN LEFT INTO NORTH ROAD TURN RIGHT INTO 12TH STREET JOIN DINKELMAN ROAD OTTO VOLEK ROAD JOIN STAPLETON ROAD TURN RIGHT INTO M13 JOIN N3 TURN RIGHT INTO WESTERN FREEWAY, TURN RIGHT INTO GREY STREET TURN LEFT INTO WEST STREET TURN LEFT INTO ALIWAY STREET TURN LEFT INTO PINE STREET, TURN RIGHT INTO RUSSEL STREET, TURN LEFT INTO LEOPOLD STREET, TO CITY MARKET, UNIVERSITY AVENUE TURN RIGHT INTO RANK NO.231/WARWICK AVENUE AND RETURN AND RETURN WITH WARWICK AVENUE TURNING LEFT INTO CANNONGATE ROAD ALONG N3 OFF RAMP AND USING THE SAME ROUTE PROCEEDING TO KK HOSTEL TAXI RANK.



LGKZNG27-2018-OCT

REGION: ALL

12.9 KWADABEKA D TO DURBAN AND RETURN

FROM KWADABEKA D TAXI RANK, PASSING KWADABEKA CLINIC TURN RIGHT INTO NORTH ROAD, TURN RIGHT INTO 3RD AVENUE, JOIN DINKLEMAN ROAD, JOIN OTTO VOLEK ROAD, JOIN STAPLETON ROAD, TURN LEFT TO M13, JOIN N3, WESTERN FREE WAY, TURN RIGHT INTO GREY STREET, TURN LEFT INTO WEST STREET, TURN LEFT INTO ALIWAL STREET, TURN LEFT INTO PINE STREET, TURN RIGHT INTO RUSSEL STREET, TURN LEFT INTO LEOPOLD STREET, TURN RIGHT INTO CITY MARKET, UNIVERSITY AVENUE, TURN RIGHT INTO RANK NO. 231 WARWICK AVENUE AND RETURN WITH WARWICK AVENUE, TURN LEFT INTO CANNONGATE ROAD ALONG N3 OFF RAMP AND USING THE SAME ROUTE IN THE OPPOSITE DIRECTION AND PROCEED TO KWADABEKA D TAXI RANK.

- 12.10 KK HOSTEL TO DURBAN AND RETURN FROM KK TAXI RANK TURN LEFT INTO NORTH ROAD, TURN RIGHT INTO 12TH STREET JOIN DINKELMAN ROAD JOIN OTTO VOLEK ROAD, JOIN STAPLETON ROAD, TURN RIGHT INTO M13 JOIN N3, TURN RIGHT INTO WESTERN FREEWAY, TURN RIGHT INTO GREY STREET, TURN LEFT INTO WEST STREET, TURN LEFT INTO AILWAL STREET, TURN LEFT INTO PINE STREET, TURN RIGHT INTO RUSSEL STREET, TURN LEFT INTO LEOPOLD STREET, TO CITY MARKET, UNIVERSITY AVENUE, TURN RIGHT INTO RANK NO. 231/ WARWICK AVENUE AND RETURN WITH WARWICK AVENUE TURNING LEFT INTO CANNONGATE ROAD ALONG N3 OFF RAMP AND USING THE SAME ROUTE PROCEEDING TO KK HOSTEL TAXI RANK.
- 12.11 KWA-DABEKA A TO PINETOWN AND RETURN FROM KWA-DABEKA A TAXI RANK, PASSING KK HOSTEL TURN LEFT INTO NORTH ROAD, TURN LEFT INTO 3RD AVENUE, JOINING DINKELMAN ROAD, TURN RIGHT INTO SHEPSTONE ROAD, TURN RIGHT INTO CROMPTON STREET, TURN RIGHT INTO UNION LANE, TURN LEFT INTO GLENUGIE ROAD JOINING MOODIE STREET, TURN LEFT INTO HILL STREET, INTO HILL STREET TAXI RANK AND RETURN WITH HILL STREET, TURN LEFT INTO MOODIE STREET JOIN STREET JOIN GLENUGIE ROAD TURN RIGHT INTO LAUTH STREET, TURN LEFT INTO CROMPTON STREET, TURN LEFT INTO SHEPSTONE ROAD TURN RIGHT INTO DINKELMAN ROAD TURN LEFT INTO NORTH ROAD, AND PROCEED TO KWA-DABEKA "A" TAXI RANK.
- 12.12 FROM KWA DABEKA, D TAXI RANK, PASSING KWA- DABEKA CLINIC TURN RIGHT INTO NORTH ROAD, TURN RIGHT INTO 3RD AVENUE JOIN DINKELMAN ROAD, TURN RIGHT INTO SHEPSTONE ROAD, TURN RIGHT INTO CROMPTON STREET, TURN RIGHT INTO UNION LANE, TURN LEFT INTO GLENUGIE ROAD JOIN MOODIE STREET, TURN RIGHT INTO HILL STREET, INTO HILL TAXI RANK AND RETURN WITH HILL STREET, TURN LEFT INTO MOODIE STREET JOIN GLENUGIE ROAD, TURN RIGHT INTO LAUTH STREET, TURN LEFT INTO CROMPTON STREET, TURN LEFT INTO SHEPSTONE ROAD, TURN RIGHT INTO DINKELMAN ROAD, TURN LEFT INTO 1ST AVENUE, LEFT INTO NORTH ROAD AND PROCEED TO KWA DABEKA "D" TAXI RANK.
- 12.13 FROM KK RANK TURN LEFT INTO NORTH ROAD, TURN RIGHT INTO 12TH STREET, JOIN DINKELMAN ROAD, TURN RIGHT INTO SHEPSTONE ROAD, TURN RIGHT INTO CROMPTON STREET, TURN RIGHT INTO UNION LANE, TURN LEFT INTO GLENUGIE ROAD, JOIN MOODIE STREET, TURN LEFT INTO HILL STREET INTO HILL STREET INTO HILL STREET, JOIN GLENUGIE ROAD, TURN RIGHT INTO LAUTH STREET, TURN LEFT INTO CROMPTON STREET, TURN LEFT INTO SHEPSTONE ROAD, TURN RIGHT INTO DINKELMAN ROAD, TURN RIGHT INTO 1ST AVENUE, TURN LEFT INTO NORTH ROAD, TURN RIGHT INTO AND INTO KK TAXI RANK.



LGKZNG27-2018-OCT

REGION: ALL

12.14 FROM KK TAXI RANK TURN LEFT INTO NORTH ROAD, TURN RIGHT INTO 12TH STREET, JOIN DINKELMAN ROAD, TURN RIGHT INTO SHEPSTONE ROAD, TURN LEFT INTO CROMPTON STREET, TURN RIGHT INTO LAUTH STREET, TURN LEFT INTO GLENUGIE ROAD, TURN RIGHT INTO OLD MAIN ROAD, RICHMOND ROAD, TURN RIGHT INTO TRAFFORD STREET, JOIN GOODWOOD ROAD, TURN LEFT INTO MAHOGANY ROAD TO A DESIGNATED TAXI STOP AND RETURN ALONG THE SAME ROUTE TO KK TAXI RANK.

FROM KK TAXI RANK TURN LEFT INTO NORTH ROAD, TURN RIGHT INTO 12TH STREET JOIN DINKELMAN

ROAD, TURN RIGHT INTO SHEPSTONE ROAD, TURN RIGHT INTO CROMPTON STREET, TURN RIGHT INTO LAUGHT STREET, TURN LEFT INTO GLENUGIE ROAD, TURN RIGHT INTO OLD MAIN ROAD, RICHMOND ROAD, TURN RIGHT INTO TRAFFORD STREET JOIN HILLCLIMB ROAD, TO MONZA ROAD TO A DESIGNATED TAXI STOP, AND RETURN ALONG THE SAME ROUTE TO KK TAXI RANK.

FROM KK TAXI RANK TURN LEFT INTO NORTH ROAD, TURN RIGHT INTO 3RD AVENUE JOIN DINKELMAN

ROAD, TURN RIGHT INTO SHEPSTONE ROAD, TURN RIGHT INTO CROMPTON STREET, TURN RIGHT INTO LAUGHT ROAD, TURN LEFT INTO GLENUGIE ROAD, TURN RIGHT INTO OLD MAIN ROAD, RICHMOND ROAD, TURN RIGHT INTO ALEXANDER ROAD, TURN LEFT INTO MALCOM ROAD, TURN RIGHT INTO CIRCUIT ROAD, TURN RIGHT INTO CLARK ROAD, TURN LEFT UNTO ALEXANDER ROAD TO A DESIGNATED TAXI STOP, AND RETURN ALONG THE SAME ROUTE TO KK TAXI RANK.

12.15 EMTSHEBHENI PICK UP POINTS.

PICK UP POINT ONE.

FROM EMTSHEBHENI TAXI RANK ON M25 PROCEED TO P138 LEFT TO KING BHEKUZULU ROAD, PROCEED TO NAMIBIA FROM NAMIBIA BACK TO BHEKUZULU ROAD, JOIN P138, TURN RIGHT TO M25 AND BACK EMTSHEBHENI TAXI RANK.

PICK UP POINT TWO.

FROM EMTSHEBHENI TAXI RANK ON M25,STRAIGHT TO P138, LEFT TO DALMENY MAIN ROAD UNTIL EMEPHINI DAM, FROM EMEPHINI DAM BACK TO DALMENY MAIN ROAD TURN RIGHT TO P138 JOIN M25 BACK TO EMTSHEBHENI TAXI RANK.

PICK UP POINT THREE.

FROM EMTSHEBHENI TAXI RANK ON M25, STRAIGHT TO P138 TURNING AT THE INTERSECTION P138 AND MOLWENI ROAD AT GWALA'S HOUSE BACK TO P138 JOIN M25 BACK TO EMTSHEBHENI TAXI RANK.



RANK SAME ROUTES.

GAZETTE

LGKZNG27-2018-OCT

| | Province of KwaZulu-Natal | | REGION: ALL | | |
|-------|--|---|--|--|--|
| 1) | Application Number: APP0103916 | 2) | Gazette Number: LGKZNG27-2018-OCT | | |
| , | Applicant: Q MYENI ID NO. 5304265464082 Association: MASIBAMBISANE TAXI OWNERS ASSOCIATION | 4) | Applicant Address: P.O. BOX 54 MKUZE 3965 | | |
| | Existing Licence Holder: NOT APPLICABLE ID NO. NOT APPLICABLE | | Existing Licence Holder Address: NOT APPLICABLE | | |
| 7) | Type of application: NEW OPERATING LICENCE | 8) | Operating Licence Number: LGKZN0603000450 | | |
| 9) | Vehicle Type: MINIBUS | 10) | 1 X 15 (SEATED) + 0 (STANDING) | | |
| 11) | Region: UMKHANYAKUDE | | | | |
| 12.1 | FROM MKUZE TAXI RANK TO GUJINI MKUZE P2-8 TURN RIGHT P236 TURN RIGHT A1138 GUJINI AND RETURN PICK AND DROP ON THE SAME ROUTES | | | | |
| 12.2 | FROM MKUZE TAXI RANK TO MHLEKAZI MKUZE P-2-8 TURN LEFT D1887 TO MHLEKAZI AND RETURN BACK TO THE SAME ROUTES PICK AND DROP | | | | |
| 12.3 | FROM MKUZE TAXI RANK TO VELAKUKHANYA MKUZEN2 TURN LEFT D 464 TURN RIGHT P2-8 TURN LEFT A1160 TURN RIGHT A1153 TO VELUKUKHANYA AND RETURN PICK AND DROP ON THE SAME ROUTES. | | | | |
| 12.4 | FROM MKUZE TAXI RANK TO TSHANENI P2-8 TUP DROP ON THE SAME ROUTES. | FROM MKUZE TAXI RANK TO TSHANENI P2-8 TURN LEFT A 1158 TSHANENI RETURN BACK PICK AND DROP ON THE SAME ROUTES. | | | |
| 12.5 | FROM MKUZE TAXI RANK TO M AVELA STORE P2-8 TURN RIGHT P 236 TURN LEFT D1823 TO MAVEL AAND RETURN BACK PICK AND DROP ON THE SAME ROUTES | | | | |
| 12.6 | FROM MKUZE TAXI RANK TO PONGOLA MKUZE N2 TO PONGOLA TOWN AND RETURN BACK PICK ON THE SAME ROUTES. | | | | |
| 12.7 | FROM MKUZE TAXI RANK TO EKUHLEHLENI MKUZE N2 TURN RIGHT P522 BHAMBANANA TURN LEFT P443 TO D 1841 TURN LEFT TO D1911 EKUHLEHLENI CLINIC AND PICK AND DROP ON THE SAME ROUTES. | | | | |
| 12.8 | | FROM MKUZE TO MANYISENI CLINIC MKUZE N2 TURN RIGHT BHAMBANANA TURN LEFT P443 TO D1841 TO MANYISENI CLINIC AND RETURN TO THE SAME ROUTES PICK AND DROP | | | |
| 12.9 | FROM MKUZE TAXI RANK TO INGWAVUMA MKUZE N2 TURN RIGHT P522 BHAMANANA TURN LEFT P443 TO INGWAVUMA AND RETURN BACK PICK AND DROP ON THE SAME ROUTES .MKUZE TO INGWAVUMA MKUZE N2 RIGHT P5232 TURN LEFT D850 P443 TO INGWAVUMA AND RETURN PICK AND DROP ON THE SAME ROUTES. | | | | |
| 12.10 | FROM MKUZE TAXI RANK TO INGWAVUMA MKUZE N2 TURN RIGHT P522 TURN LEFT D 850 TURN LEFT D1837 TO INGWAVUMA AND RETURN PICK AND DROP ON THE SAME ROUTES. | | | | |
| 12.1° | FROM MKUZE TAXI RANK TO NDUMO TOWN MKUZE N2 RIGHT P522 BHAMBANANA TURN RIGHT P443 TURN LRFT P435 TO NDUMO AND RETURN BACK TO THE SAME ROUTES PICK AND DROP. | | | | |
| 12.12 | | FROM MKUZE TAXI RANK TO HLUHLUWE MKUZE N2 TURN LEFT TO HLUHLUWE AND RETURN PICK AND DROP TO MKUZE TAXI RANK AND SAME ROUTES. | | | |
| 12.13 | FROM MKUZE TAXI RANK TO MTUBATUBA MKUZE TAXI RANK EAGLE TO N2 TURN R102 TO MTUBATUBA AND RETURN PICK AND DROP TO MKUZE TAXI RANK AND SAME ROUTES. | | | | |
| 12.14 | FROM MKUZE TAXI RANK INTO P2-8 TURN RIGHT P236 TURN RIGHT P444 TURN RIGHT TO P444 TO MBAZWANE AND RETURN BACK PICK AND DROP ON THE SAME ROUTES. | | | | |
| 12.1 | | FROM MKUZE TAXI RANK TO MSELENI MKUZE P2-8 TURN RIGHT P236,TURN RIGHT P444 TO MSELENI D 1885 AND RETURN BACK PICK AND DROP ON THE SAME ROUTES. | | | |
| 12.16 | FROM MKUZE TAXI RANK INTO P2-8 TURN RIGHT KWAJOBE AND RETURN BACK AND DROP. | FROM MKUZE TAXI RANK INTO P2-8 TURN RIGHT P236 TURN RIGHT P444 TURN RIGHT D820 TO KWAJOBE AND RETURN BACK AND DROP. | | | |
| 12.17 | 7 FROM MKUZE TAXI RANK TO KWASIKHEMELE MI TURN D1834 AND GO STRAIGHT TO KWASIKHEM BANK SAME ROUTES | | | | |



LGKZNG27-2018-OCT

REGION: ALL

| | 1 TOVITION OF TAVALLAIA MALAI | REGION: ALL | |
|-------|---|---|--|
| 12.18 | FROM MKUZE TAXI RANK TO EMPANGENI MKUZE TAXI RANK EAI AND EMPANGENI TO NKWALINI P393 RETURN PICK AND DROP T ROUTES. | | |
| 12.19 | FROM MKUZE TAXI RANK TO KWANGWANASE, MKUZE N2 TURN RIGHT P522 BHAMBANANA TURN RIGHT TO KWANGWANASE AND RETURN BACK PICK AND DROP ON THE ROUTES. | | |
| 12.20 | FROM MKUZE TAXI RANK TO JOZINI MKUZE P2-8 TURN RIGHT P236 TURN LEFT P449 TURN LEFT P522 TO JOZINI TOWN RETURN BACK PICK AND DROP ON THE SAME ROUTES. | | |
| 12.21 | FROM MKUZE TAXI RANK TURN RIGHT EAGLE ROAD, TURN LEFT MTHUNZINI, GINGINDLOVU, STANGER, UMHLALI, SHAKASKRAAL EDGECOMBE, AVOCA TO DURBAN AND RETURN | | |
| 12.22 | FROM APPRPOVED TAXI RANK IN MKUZE, TURN LEFT KLEBE ROAD, TURN RIGHT EAGLE ROAD, TO RIGHT TO KINGFISHER, TURN RIGHT N2, STRAIGHT TO PONGOLO, PIET-RETIEF, ERMELO TURN RIGHT TO R23, TURN LEFT TO R21, TURN RIGHT TO R11, TURN LEFT TO MURRAY STREET, R29 TO BETHAL, TURN LEFT TO R29, TRIOCHARD, KINROSE ALENDRA TURN LEFT TO R50, TURN RIGHT TO N17, TURN LEFT TO N3, TURN LEFT TO N12, TURN LEFT TO ANDERSON. | | |
| 12.23 | FROM MKUZE TAXI RANK TO ULUNDI TURN LEFT TO KLEBE ROA RIGHT TO KINGFISHER CROSS N2 TO R618 TURN RIGHT TO R66 RETURN TO THE SAME ROUTE. | | |
| 12.24 | FROM APPROVED TAXI RANK IN MKUZE TO WELKOM, TURN LEFTURN RIGHT TO R11, TURN LEFT TO MURRAY STREET R29, BETI DEVON, SPRING N17 TURN LEFT TO N3, TURN LEFT TO N12 CAR WELKOM RANK AND RETURN. | HAL TRICHARD KINROSS, ALENDRA, | |
| 12.25 | NDUMO TAXI RANK TO JOHANNESBURG. TURN LEFT TO P443, TURN RIGHT TO D 1841 MANYISENI STRAK BHAMBANANA, TURN RIGHT P522 TO JOZINI NKONKONI, TURN RITURN RIGHT TO R23, TURN LEFT TO MURR BETHAL, TRICHARD, KINROSE DEVON SPRINGS, TURN RIGHT R5 LEFT TO VOORTREKKER TO BENONI RANK, TURN LEFT TO R21 TOR N17 TO GERMANY TAXI RANK, TURN TO LEFT PLANTATION S LEFT RISSIK AND TURN RIGHT TO DEVILLIERS TO PARK CITY AN TURN LEFT TO WOLMARANE TURN LEFT TO HARRISON TURN LE RETURN. | RIGHT TO N2 PONGOLA, PIET EMELO RAY STREET, R29 TO 1, PAUL KRUGER HOOFWEG, TURN TO BOKSBURG TURN RIGHT TO R29, RITREET M2 TO JOHANNESBURG, TURN ID RETURN,OR TURN TO JOE SLOVO | |
| 12.26 | FROM MKUZE TURN LEFT KELBE ROAD TURN RIGHT EAGLE ROARIGHT N2 STRAIGHT TO PONGOLA, PIET RETIEF ERMELO, TURN KINGFISHER TURN RIGHT TO R23 TURN LEFT TO R21. | | |
| 12.27 | FROM APPROVED TAXI RANK IN MKUZE TURN LEFT KLEBE ROAI RIGHT TO KINGFISHER TURN TO N2 STRAIGHT TO PONGOLA, PILTURN LEFT R21 TURN RIGHT R11 TURN LEFT MURRAY STREET ITRIOCHARD KINROS ALENDRA, AND SPRINGS N17 TURN RIGHT PAUL KRUGER HOOFWEG TURN, LEFT TO BENONI R29 TURN LEBENONI TAXI RANK TURN, TO PIANTATION STREET M2, TURN LETO PARK CITY IN JOHANNESBURG OR TURN LEFT JEOXLOVO, TLEFT HARRISION TO DEVILLERS TO PARK CITY IN JOHANNESBU | ET RETIEF, EMELO TURN RIGHT R23 R29 TO BETHAL, TURN LEFT R29 VYFDELAAN R29, TURN RIGHT R51 FT TO VOORTREKKER STRAIGHT TO FT TO RISSIK TURN RIGHT DIVILLERS URN LEFT TO WOLMARNE AND TURN | |



LGKZNG27-2018-OCT

REGION: ALL

Application Number: APP0104041

3) Applicant: M DLAMINI ID NO. 7503121250084

Association: UMZIMKHULU TAXI OWNERS

ASSOCIATION

Existing Licence Holder: ZL KESWA

ID NO. 5205115796088

2) Gazette Number: LGKZNG27-2018-OCT

4) **Applicant Address:** P O BOX 91 **UMZIMKHULU** KWAZULU NATAL

3297

Existing Licence Holder Address:

664 IXOPO UMZIMKHUI U **UMZIMKHULU KWA-ZULU NATAL** 3276

Type of application: DECEASED TRANSFER AND NEW 8)

OPERATING LICENCE

Vehicle Type: MINIBUS

11) Region: SISONKE

Operating Licence Number: LKNKZN0150854

1 X 15 (SEATED) + 0 (STANDING)

ROUTE 1 12.1

DEPARTURE FROM: UMZIMKULU TO DESTINATION: MATATIELE

From Umzimkulu Taxi Rank turn right join R56 pass Clydesdale proceed and pass Ibisi Township, Rietvlei Location proceed and turn right join R56 pass Wimpy proceed join Hope Street proceed and turn left join R56 pass Cedaville proceed and turn right join Market Street to matatiele taxi Rank and return on the same route.

12.2

DEPARTURE FROM: UMZIMKULU TO DESTINATION: KOKSTAD

From Umzimkulu Taxi Rank turn right join R576 proceed pass Clydsdale J.s.s. proceed and pass Ibisi/Ship proceed and pass Rietvlei location proceed and pass, Ngqumarheni juction proceed and turn right join R56, pass Wimpy proceed and join Hope Street turn right join Dower Street to Kokstad Taxi Rank and return on the same route.

12.3 **ROUTE 11**

UMZIMKHULU TO DURBAN

Umzimkhulu Taxi Rank turn left join R56 proceed pass Ixopo pass Richmond proceed and turn right join Umlaas road and join N3 pass Camperdown pass Marian Hill Toll Plaza proceed and turn left to M1 Richmond Road off ramp turn left to Richmond Road proceed join M31 Old main Road (drop off) and proceed and turn right to Crompton Road turn left to M13 proceed and turn right to Berea Road join West Street and turn left to Brook Road and turn to Durban Theatre Lane Taxi Rank.

PINETOWN ALTERNATIVE ROUTE

from Umzimkulu Taxi Rank turn right join R56 pass Ixopo,pass Richmond turn right to Umlaas road join N3 take M13 off ramp proceed on M13 turn left to M31 Old main Road (drop off proceed and turn right to Crompton turn left to M13 join N3 proceed turn right to Berea Road join West Street and turn left to Brook road and turn right to Durban Theatre Lane Taxi Rank.

From Theatre Lane Taxi Rank join West Street turn left to russell Street turn left to Pine Street join N3 pass marian Hill, pass Camper down turn left to Umlaas Road turn left to r56 pass Richmond pass Ixopo proceed turn right to Umzimkhulu Taxi Rank.

12.4 **ROUTE 12**

DEPARTURE FROM:UMZIMKULU TO DESTINATION:UMTATA

From Umzimkulu Taxi rank turn right join R56 pass Clydesdale Location proceed and pass Ibisi Location proceed and pass Rietvlei Location and Hospital proceed and turn left join N2 pass Mt Ayliff pass M.T. Frere There are drop offs pass Qumbu .there are drop offs proceed and pass Tsolo Branch proceed pass North Crest Cross Umtata Bridge proceed and turn right join Eagle Street to Umtata Main Taxi rank and return on the same route.



LGKZNG27-2018-OCT

REGION: ALL

12.5 ROUTE 15

DEPARTURE FROM: UMZIMKHULU TO DESTINATION: PIETERMARITZBURG

From Umzimkhulu Taxi Rank turn left join R56 pass Ixopo proceed and pass richmond proceed and pass Thornville proceed and join Alexander proceed turn left join Chief Albert Street proceed turn right join Langalibalele Street proceed turn left join Boschof turn left to Shoprite Pietermaritzburg taxi rank and return on the same route.

12.6 ROUTE 16

DEPARTURE FROM: UMZIMKULU TO DESTINATION: KOKSTAD

From Umzimkulu Taxi Rank turn right join R576 proceed and pass Clydsdale J.S.s. proceed and pass Ibisi/ship proceed pass Rietvlei Location proceed and pass,Ngqumarheni juctionproceed and turn right join R56,pass Wimpy proceed and join Hope Street proceed turn right join Dower Street to Kokstad taxi Rank and return on the same route.

12.7 ROUTE 17.

DEPARTURE FROM: UMZIMKHULU TO DESTINATION: IXOPO

From Umzimkhulu Taxi Rank turn left join R56 proceed and pass Carisbrook Station proceed and pass and Hopewell Branch and turn left join Margaret Street pass Ixopo High School proceed and pass KFC and turn right to Ixopo Taxi Rank and return onthe route.

N.B.THERE ARE PICK-UPS AND DROP-OFFS ALONG THE WAY.

12.8 ROUTE 18

DEPARTURE FROM UMZIMKULU TO DESTINATION :HARDING

From Umzimkulu Taxi Rank turn right join R56 proceed and pass Clydesdale proceed and pass Ibisi Township proceed and pass Rietvlei Secondary senior Secondary School proceed and turn right to Rietvlei Taxi rank and Hospital there are drop-off and pick-ups return back and turn right join R56 proceed ABND turn left at Magalela join N2 drop -off and pick-ups proceed and turn right join marchison Street and cross Masgrave Street proceed and turn left join Field Street to Harding Taxi rank and return on the same route.

12.9 ROUTE 19

DEPARTURE FROM UMZIMKULU TO DESTINATION RIETVLEI

From Umzimkhulu Taxi Rank turn right join R56 proceed and pass Clydesdale pass Mabholidi Branch and there are drop-offs & pick-ups pass Stral Hoek Branch (Drop-off& pick-ups) proceed to eluthumeni there are drop-offs & pick-offs & pick-ups) process to KwaZulu and Slovas (drop-offs&pick-ups) process to Duze Duze & S.Damoyi there are drop-offs&pick-ups proceed and cross Matugulu Bridge,to Mlozana J>S.S.(drop-offs &pick-ups) proceed and cross Ibisi Location to Esimpintshweni &Esihlahleni (drop-offs & pick-ups) proceed & Cross Elucingweni Bridge to Kokshill Stop(drop-off&pickups))proceed to KwaNkosi Stop (drop-off &pickups) proceed to KwaNkosi Stop dropoffs&pick-ups) process &pass Grave Yard to Pholapaki& Mahobe Branch(drop-offs&pick-ups))process and pass Kwanobila School & Rietvlei J.S.S. proceed and cross Donkerhoek Bridge & pass Bridge pass Erhawuka Branch turn right Taxi Rank and return on the same route.

12.10 ROUTE 25

DEPARTURE: UMZIMKHULU RIVERSIDE TO DESTINATION KOKSTAD

From Umzimkhulu(Riverside) Taxi rank proceed and pass Nyanisweni Location Cross Railway Line proceed Sidikedeni Location proceed and pass Egiton Location proceed and pass Malenge Bridge proceed and Ntsikeni Police Station proceed and pass Bawinile Store and pass pass Bhishobi proceed and pass Zama Zama Store and cross Marheweni Bridge proceed and pass Nomarhankana Location proceed and pass Mkangala Location ,Dontsu Mlezana proceed and pass Drissin Location and pass Mabhokisi Farm proceed and pass Marhelane Garage proceed and pass Dikoko Farm proceed and pass Etrick proceed and pass Kwakhathi Farm proceed and pass Kark Post proceed and pass Tshayamoya Road proceed and pass MT Carry School and pass Shell Garage proceed and pass Police Station turn left to Kokstad Taxi Rank and return on the same route.THERE ARE PICK-UPS AND DROP-OFF ALONG THE WAY.



LGKZNG27-2018-OCT

REGION: ALL

Application Number: APP0104066 2) Gazette Number: LGKZNG27-2018-OCT 3) Applicant: DM NXELE 4) **Applicant Address:** ID NO. 6602245406084 K 90 KWADABEKA T/SHIP Association: RICHMOND TAXI OWNERS KWAZULU-NATAL **ASSOCIATIONS** 5) Existing Licence Holder: NOT APPLICABLE **Existing Licence Holder Address: ID NO. NOT APPLICABLE** NOT APPLICABLE 7) Type of application: NEW OPERATING LICENCE 8) **Operating Licence Number: NOTAVAILABLE** 9) Vehicle Type: MINIBUS 10) 1 X 15 (SEATED) + 0 (STANDING) 11) Region: UMGUNGUNDLOVU 12.1 MASANGAZANE TO RICHMOND. INBOUND: FROM MASANGAZANE - P121/D388 (KPX0025) ROUTE PASSING, P121, SHEPSTONE TO RICHMOND RANK NO.1-OFF SHEPSTONE STREET (KPX0023). OUTBOUND: FROM RICHMOND RANK NO.1-OFF SHEPSTONE STREET (KPX0023) ROUTE PASSING SHEPSTONE, P121 TO MASANGAZANE - P121/D388 (KPX0025). 12.2 GENGESHE TO RICHMOND. **INBOUND** FROM: GENGESHE ROUTE - PASSING: D684, P121, MR5, SHEPSTONE STREET TO RICHMOND RANK NO.1 SHEPSTONE STREET (KPX0024). OUTBOUND FROM: RICHMOND RANK NO.1 SHEPSTONE STREET (KPX0024) ROUTE - PASSING: SHEPSTONE STREET, MR5, P121, D684 TO GENGESHE. 12.3 INDALENI TO RICHMOND INBOUND FROM: NDALENI ROUTE - PASSING: D1229, SHEPSTONE STREET TO RICHMOND RANK NO. 1-SHEPSTONE STREET (KPX0024). OUTBOUND FROM: RICHMOND RANK NO. 1-SHEPSTONE STREET (KPX0024) ROUTE - PASSING: SHEPSTONE STREET, D1229 TO NDALENI. 12.4 SIMOZOMENI TO RICHMOND. INBOUND: FROM SIMOZOMENI ROUTE - PASSING D1230, D1229, SHEPSTONE STREET TO RICHMOND RANK NO.1-SHEPSTONE STREET (KPX0024).

OUTBOUND: FROM RICHMOND RANK NO.1-SHEPSTONE STREET (KPX0024) ROUTE - PASSING:

SHEPSTONE STREET, D1229, D1231, D1230 TO SIMOZOMENI.



LGKZNG27-2018-OCT

REGION: ALL

1) Application Number: APP0104079

3) Applicant: TT MBAMBO ID NO. 6210220942089

Association: ZAMUKUKHANYA TAXI OWNERS

ASSOCIATION

5) Existing Licence Holder: NOT APPLICABLE

ID NO. NOT APPLICABLE

2) Gazette Number: LGKZNG27-2018-OCT

4) Applicant Address: P O BOX 12449 MURCHISON KWAZULU-NATAL 4250

Existing Licence Holder Address:

NOT APPLICABLE

7) Type of application: NEW OPERATING LICENCE

9) Vehicle Type: MINIBUS

8) Operating Licence Number: NOTAVAILABLE

10) 1 X 15 (SEATED) + 0 (STANDING)

11) Region: UGU-OGWINI

- 12.1 FROM ZAMOKUKHANYA TAXI RANK TO POINT WITH THE PROVINCE OF KZN ONLY. NO PICKING UP OR SETTING DOWN OF PASSENGERS EN ROUTE.
- 12.2 PORT SHEPSTONE TO MBOTSHE FROM PORT SHEPSTONE APPROVED TAXI RANK INTO RYDER STREET TURN RIGHT INTO PORT SHEPSTONE OLD MAIN ROAD CR 107 AND PROCEED TO MBOTSHE AREA. OFF LOAD AND RETURN ALONG FORWARD ROUTE IN REVERSE.
- 12.3 PORT SHEPSTONE TO MGANKA: FROM PORT SHEPSTONE APPROVED TAXI RANK INTO RYDER STREET TURN RIGHT INTO PORT SHEPSTONE OLD MAIN ROAD CR 107 PROCEED ALONG R107 AND PASS BHOBHOYI TURN LEFT INTO D1014 AND PROCEED TO MGANKA. OFF LOAD, LOAD AND RETURN ALONG FORWARD ROUTE IN REVERSE.
- 12.4 MURCHISON (REHOBOTH) TO PORT SHEPSTONE

FROM MURCHISON TAXI RANK TURN RIGHT INTO MAIN HARDING ROAD AND TURN RIGHT INTO D412 ESPERANZER DRIVE PICK AND DROP TO REHOBOTH AND RETURN BACK INTO MAIN HARDING ROAD PROCEED TO MARBURG AND TURN LEFT INTO NELSON MANDELA DRIVE PICK AND DROP ALONG THE WAY TURN RIGHT INTO RYDER STREET ANOTHER RIGHT INTO DENNIS SHEPSTONE ROAD AND LEFT INTO CORNER STREET PROCEED AND TURN PROCEED TO PASS MARBURG AND TURN LEFT INTO NELSON MANDELA DRIVE PICK AND DROP ALONG THE WAY TURN RIGHT INTO RYDER STREET ANOTHER RIGHT INTO DENNIS SHEPSTONE ROAD AND LEFT INTO CORNER STREET PROCEED AND TURN RIGHT INTO BAZLEY CROSS R102 AND TURN LEFT INTO SINCLAIR ROAD PICK AND DROP INTO ORIBI PLAZA THEN PROCEED INTO AIKEN STREET TURN LEFT ON NELSON MANDELA DRIVE THEN RIGHT INTO RYDER STREET PROCEED INTO PORT SHEPSTONE TAXI RANK AND RETURN BACK USING THE SAME ROUTES AS DESCRIBED.

12.5 MURCHISON (ORIBI FLATS) TO PORT SHEPSTONE

FROM MURCHISON TAXI RANK TURN LEFT INTO MAIN HARDING ROAD AND TURN LEFT INTO P262 ORIBI FLATS PICK AND DROP PROCEED TO IDWALA MILLS AND RETURN AND TURN LEFT INTO MAIN HARDING ROAD PROCEED TO MARBURG TURN LEFT TO NELSON MANDELA DRIVE.

12.6 MURCHISON (MADAKANE) TO PORT SHEPSTONE

FROM MURCHISON TAXI RANK TURN RIGHT INTO MAIN HARDING ROAD THEN LEFT INTO D1098 INTO MADAKANE AREA PICK AND DROP ALONG THE WAY AND RETURN BACK INTO HARDING MAIN ROAD TURN RIGHT PROCEED INTO MARBURG PICK AND DROP. TURN LEFT INTO NELSON MANDELA DRIVE PICK AND DROP ALONG THE WAY TURN RIGHT INTO RYDER STREET ANOTHER RIGHT INTO DENNIS SHEPSTONE ROAD LEFT INTO CORNER STREET PROCEED AND TURN RIGHT INTO BAZLEY CROSS R102 AND TURN LEFT INTO SINCLAIR ROAD PICK AND DROP INTO ORIBI PLAZA THEN PROCEED INTO AIKEN STREET TURN LEFT ON NELSON MANDELA DRIVE THEN RIGHT IN RYDER STREET PROCEED INTO PORT SHEPSTONE TAXI RANK AND RETURN BACK USING THE SAME ROUTES AS DESCRIBED.



LGKZNG27-2018-OCT

REGION: ALL

12.7 MURCHISON (JESUS) TO PORT SHEPSTONE

FROM MURCHISON TAXI RANK TURN LEFT INTO MAIN HARDING ROAD AND TURN LEFT INTO KWANGWABE PROCEEDING INTO JESUS LOCATION PICK AND DROP INTO SASTI ROAD AND TURN LEFT INTO DAIRY ROAD CROSS P464 INTO PROTEA ROAD THEN TURN LEFT INTO NELSON MANDELA DRIVE PICK AND DROP ALONG THE WAY TURN RIGHT INTO RYDER STREET ANOTHER RIGHT INTO DENNIS SHEPSTONE ROAD AND LEFT INTO CORNER STREET PROCEED AND TURN RIGHT INTO BAZLEY CROSS R102 AND TURN LEFT INTO SINCLAIR ROAD PICK AND DROP INTO ORIBI PLAZA THEN PROCEED INTO AIKEN STREET TURN LEFT ON NELSON MANDELA DRIVE THEN RIGHT INTO RYDER STREET PROCEED INTO PORT SHEPSTONE TAXI RANK AND RETURN BACK USING THE SAME ROUTES AS DESCRIBED.

12.8 MURCHISON TO (MBOTSHA) TO PORT SHEPSTONE (ALTERNATIVE)

FROM MURCHISON TAXI RANK TURN LEFT INTO MAIN HARDING ROAD AND TURN RIGHT INTO D1014 PICK AND DROP PROCEED INTO MBOTSHA PASSING MGANKA AND TURN BACK INTO MAIN HARDING ROAD PROCEED INTO MARBURG TURN LEFT INTO NELSON MANDELA DRIVE AND PICK AND DROP ALONG THE WAY TURN RIGHT INTO RYDER STREET ANOTHER RIGHT INTO DENNIS SHEPSTONE ROAD AND LEFT INTO CORNER STREET PROCEED AND TURN RIGHT INTO BAZLEY CROSS R102 AND TURN LEFT INTO SINCLAIR ROAD PICK AND DROP INTO ORIBI PLAZA THEN PROCEED INTO AIKEN STREET TURN LEFT ON NELSON MANDELA DRIVE THEN RIGHT INTO RYDER STREET PROCEED INTO PORT SHEPSTONE TAXI RANK AND RETURN BACK USING THE SAME ROUTES AS DESCRIBED.

12.9 MURCHISON TO IZINGOLWENI.

MURCHISON TAXI RANK TURN RIGHT INTO MAIN HARDING ROAD AND PROCEED ALONG MAIN HARDING ROAD DROP ALONG THE WAY TURN LEFT INTO IZINGOLWENI AND RIGHT P284 IZINGOLWENI TAXI RANK. RETURN BACK WITH NO PASSENGER USING THE SAME ROUTES AS DESCRIBED.

12.10 MURCHISON TO PORT SHEPSTONE

FROM MURCHISON TAXI RANK TURN LEFT INTO MAIN HARDING ROAD PICK AND DROP MAVESHE, CROSS ROADS, NKONKA, KWASTHOLE, KING, MASHEMBENI, GANYAZA, NDUNENI, NOBAMBA, JOJI, ABC, NGWABE, NYENYEZI, MERLEWOOD, MARBURG PROCEED ALONG TURN LEFT INTO NELSON MANDELA DRIVE PICK AND DROP ALONG THE WAY TURN RIGHT INTO RYDER STREET ANOTHER RIGHT INTO DENNIS SHEPSTONE ROAD AND LEFT INTO CORNER STREET PROCEED AND TURN RIGHT INTO BAZLEY CROSS R102 AND TURN LEFT INTO SINCLAIR ROAD PICK AND DROP INTO ORIBI PLAZA THEN PROCEED INTO AIKEN STREET TURN LEFT ON NELSON MANDELA DRIVE THEN RIGHT INTO RYDER STREET PORT SHEPSTONE TAXI RANK AND RETURN BACK USING THE SAME ROUTES AS DESCRIBED WITH PASSENGERS.

12.11 MURCHISON (ILLOVO MILLS) TO PORT SHEPSTONE

FROM MURCHISON TAXI RANK LEFT INTO MAIN HARDING ROAD PROCEED INTO MARBURG PICK AND DROP TURN LEFT INTO LEFT INTO P464 PROCEED INTO ILLOVO MILLS AND TURN LEFT INTO PELICAN ROAD AND TURN RIGHT INTO ALBERSVILLE ROAD AND LEFT INTO MEMORIAL ROAD PROCEED INTO REYNOLDS STREET AND TURN RIGHT INTO NELSON MANDELA DRIVE PICK AND DROP ALONG THE WAY TURN RIGHT INTO RYDER STREET ANOTHER RIGHT INTO DENNIS SHEPSTONE ROAD AND LEFT INTO CORNER STREET PROCEED AND TURN RIGHT INTO BAZLEY CROSS R102 AND TURN LEFT INTO SINCLAIR ROAD PICK AND DROP INTO ORIBI PLAZA THEN PROCEED INTO AIKEN STREET TURN LEFT INTO -NELSON MANDELA DRIVE THEN RIGHT INTO RYDER STREET PROCEED INTO PORT SHEPSTONE TAXI RANK AND RETURN BACK USING THE SAME ROUTES AS DESCRIBED.

12.12 MURCHISON (MKHOLOMBE) TO PORT SHEPSTONE

FROM MURCHISON TAXI RANK TURN LEFT INTO MAIN HARDING ROAD AND TURN LEFT INTO MKHOLOMBE RETURN BACK INTO CROSS MAIN HARDING ROAD INTO PALM ROAD (MERLEWOOD) AND TURN RIGHT (UNKNOWN ROAD) BACK INTO MAIN HARDING ROAD PROCEED TO PASS MARBURG AND TURN LEFT INTO NELSON MANDELA DRIVE PICK AND DROP ALONG THE WAY TURN RIGHT INTO RYDER STREET ANOTHER RIGHT INTO DENNIS SHEPSTONE ROAD AND LEFT INTO CORNER STREET PROCEED AND TURN RIGHT INTO BAZLEY CROSS R102 AND TURN LEFT INTO SINCLAIR ROAD PICK AND DRIVE THEN RIGHT INTO RYDER STREET PROCEED INTO AIKEN STREET TURN LEFT ON NELSON MANDELA DRIVE THEN RIGHT INTO RYDER STREET PROCEED INTO PORT SHEPSTONE TAXI RANK AND RETURN BACK USING THE SAME ROUTES AS DESCRIBED.



LGKZNG27-2018-OCT

REGION: ALL

1) Application Number: APP0104083

 Applicant: MC HAYWARD ID NO. 7008050240080

Association: SYDENHAM TAXI OWNERS ASSOCIATION

2) Gazette Number: LGKZNG27-2018-OCT

4) Applicant Address: 22 GARBUTT ROAD SHERWOOD DURBAN KWA-ZULU NATAL

4091

5) Existing Licence Holder: NOT APPLICABLE

ID NO. NOT APPLICABLE

6) Existing Licence Holder Address:

NOT APPLICABLE

7) Type of application: NEW OPERATING LICENCE

8) Operating Licence Number: LKNKZN015089

9) Vehicle Type: MINIBUS TAXI

10) 1 X 9-16 (SEATED) + 0 (STANDING)

11) Region: DURBAN CENTRAL

12.1 Route A1: DURBAN TO SYDENHAM AND RETURN

From Approved Taxi Rank 53A onSoldiers Way, along Soldiers Way, right into Pine Street, right into Russel Street, left into Leopold Street, into Market REoad, right into Smith Street, right into Warwick Avenue, left into Cannongate Road, into the Western Freeway (N3), Westbound, along N3, left into Brickfield Road off-ramp, into Garth Road, along Garth Road passing Jesus Dome Christian Centre, turning right into Waterfall Road, proceed straight into Randles Road, turning right into Stanley Copley Drive, turning left into Alpine Road proceed along Alpine into Ontersite Avenue, then left into Ilala Road, into Supply Road left into Electron Road, into Royal Palm, right into Intersite Avenue, into Alpine Road proceed along Alpine turning right into Stanley Copely Drive, to the Rank on Stanley Copley Drive, near King George Hospital 's main gate From the Rank on Stanley Copley Drive, outside king George Hospital, proceed straight into Rippon Road, turn left into Abrey Road, into Sparks Road, turning right into Randles Road, left along Randles into Western Freeway (N3), Eastbound, along the N3 into Old Dutch Road into Alice Street, right into Grey Street, turning left into Commercial Road left into Field Street, right into Prince Edward Street, right into Soldiers Way and proceed to Rank 53A on Soldiers Way

NB: PASSENGERS TO BE PICKED UP AND DROPPED OFF AT THE TAXI STOPS PROVIDED AND AUTHORISED BY THE MUNICIPALITY. RESTRICTED FROM PICKING UP PASSENGERS ALONGTHE INNER CIRCLE ROUTE.

12.2 ROUTE A3: DURBAN TO SYDENHAM AND RETURN

From Approved Taxi Rank 53A on Soldiers Way, along Soldiers Way, right into Pine Street, rught into Russell Street, left into Leopold Street, into Market Road, right into Smith Street, right into Warwick Avenue, left into Cannongate Road, into the Western Freeway (N3), Westbound, along N3, left into an off-ramp to Brickfield Road, along Brickfield Road into Alpine Road, left into Foxglove Place, Place, turning around going up Dahlia Road, turning right into Muscari Road, left into Nerina Road, left into Stanley Copely Drive, left into lupin Road around the traffic circle, into Tulip Road, around the circle into Crocus Road, into Dahlia Road, turning right into Larkspur Road, then turning left into Alpine Road, proceed along Alpine into Alpine into Intersite Avenue, then left into Ilala Road, into Supply Road left into Electron Road, into Royal Palm, right into Intersite Avenue, into Alpine Road proceed along Alpine turning right into Brickfield Road, turning right into Randles Road, left into an on-ramp to the Western Freeway (N3), eastbound, along the N3, turning right into Broad Street Street, then left into West Street, left into Aliwal Street, left into Ordnance Road, left into Soldiers Way and proceed to Rank 53A on Soldiers Way.

NB: PASSENGERS TO BE PICKED UP AND DROPPED OFF AT THE TAXI STOPS PROVIDED AND AUTHORISED BY THE MUNICIPALITY. RESTRICTED FROM PICKING UP PASSENGERS ALONG THE INNER CIRCLE ROUTE.



LGKZNG27-2018-OCT

REGION: ALL

Application Number: APP0104090

Applicant: MW MCINEKA ID NO. 7511095162086

3)

Association: FOLWENI TAXI ASSOCIATION

Existing Licence Holder: NOT APPLICABLE **ID NO. NOT APPLICABLE**

Type of application: NEW OPERATING LICENCE

9) Vehicle Type: MINIBUS 11) Region: NINGIZMU 1

7)

8) **Operating Licence Number: NOTAVAILABLE**

Existing Licence Holder Address:

Gazette Number: LGKZNG27-2018-OCT

10) 1 X 15 (SEATED) + 0 (STANDING)

Applicant Address:

P O BOX 222219

KWA-ZULU NATAL

NOT APPLICABLE

ISIPINGO

4110

12.1 FOLWENI TO DURBAN

> STARTING POINT ON D994, PASSING DEPARTMENT OF AGRICULTURE, NJAPHA STORE, ZAMAKAHLE STORE, CHARLES SABLEO HIGH SCHOOL, NATHANIEN HP SCHOOL, TURN RIGHT R603, LEFT M35, LEFT OLD MAIN ROAD, INTO JEFFELS ROAD, INTO WILCOX ROAD, PASS TRADE CENTRE, RIGHT R102/PROSPECTO ROAD, LEFT N2, LEFT INTO M4, LEFT MOORE ROAD, RIGHT WARWICK AVENUE, INTO UNIVERSITY AVENUE AND PROCEED TO THE UNIVERSITY CAR PARK RANK.

2)

4)

RETURN TRIP

FROM UNIVERSITY AVENUE, TURN RIGHT LANCERS ROAD, LEFT WILLS ROAD, LEFT SYRINGA ROAD, LEFT BEREA ROAD, INTO WEST STREET, RIGHT PARK STREET, INTO M4 / INKOSI ALBERT LUTHULI HIGHWAY, LEFT N2, PASS DURBAN INTERNATIONAL AIRPORT, TURN RIGHT PROSPECTON ROAD, LEFT WILCOX ROAD, INTO JEFFELS ROAD, RIGHT M35, PASSING MALUKAZI TOWNSHIP, AFTER MBHOKODWENI BRIDGE, PICK AND DROP OFF PASSENGERS, LEFT NDABEZITHA ROAD AND RANK AT FOLWENI TAXI RANK.

12.2 2. FOLWENI TO JACOBS.

> FROM FOLWENI TAXI RANK ON NDABEZITHA ROAD, PROCEED ALONG NDABEZITHA ROAD, TURN RIGHT M35, TURN LEFT TO OLD MAIN ROAD, INTO JEFFELS ROAD, INTO WILCOX ROAD, PASS TRADE CENTRE, TURN RIGHT TO PROSPECTON ROAD, TURN LEFT INTO N2, PASS DURBAN INTERNATIONAL AIRPORT, LEFT INTO INKOSI ALBERT LUTHULI HIGHWAY, TURN OFF MEREWENT, RIGHT DURANTA ROAD, TÚRN LEFT LANSDOWNE ROAD, RIGHT LERWICK ROAD, LEFT CHAMBERLAIN ROAD, LEFT BLUFF ROAD, TURN RIGHT BLAFOUR ROAD, PROCEED STRAIGHT THEN TURN LEFT INTO TEAKWOOD ROAD, INTO JACOBS ROAD, TURN AROUND AT THE M4 INTERCHANGE, BACK ALONG BALFOUR ROAD, RIGHT INTO QUALITY STREET, LEFT M4 / INKOSI ALBERT LUTHULI HIGHWAY, LEFT N2, RIGHT PROSPECTON ROAD, LEFT OLD MAIN ROAD, RIGHT TO JADWAT STREET, INTO ISIPINGO TAXI RANK.

12.3 3. FOI WENI TO PROSPECTON.

> FROM AN APPROVED TAXI RANK IN FOLWENI, PROCEED ALONG NDABEZITHA ROAD, TURN RIGHT M35, PROCEED ALONG M35. LEFT INTO OLD MAIN ROAD. TURN RIGHT JEFFELS ROAD. INTO JOYNER ROAD. PASS TOYOTA COMPANY, TURN LEFT TO THE AVENUE EAST, TURN RIGHT PROSPECTON ROAD, LEFT OLD MAIN ROAD, RIGHT JADWAT STREET, TO AN APPROVED RANK AT ISIPINGO.

12.4 FROM ISIPINGO RANK ON JADWAT STREET, RIGHT OLD MAIN ROAD, TURN RIGHT TO M35, PROCEED TOWARDS MALUKAZI TOWNSHIP. AFTER PÁSSING MBHOKODWENI BRIDGE, DROPPING AND PICKING OF PASSENGERS GOING TO FOLWENI, PASSING EMATSHENI AMHLOPHE, NSIMBINI, POLICE STATION, NKONKA RESERVE, DODOZA RESERVE, FOLWENI GARAGE, FOLWENI POLICE STATION, TURN LEFT NDABEZITHA ROAD, INTO FOLWENI TAXI RANK AND RETURN BACK ON THE SAME ROUTE.

12.5 4. FOLWENI TO WINKELSPRUIT.

> FROM FOLWENI TAXI RANK, PROCEED ALONG NDABEZITHA ROAD, RIGHT TO M35, LEFT OLD MAIN ROAD, TURN RIGHT JEFFELS ROAD, INTO JOYNER ROAD, TURN RIGHT INTO KINGSWAY, OVER MBHOKODWENI BRIDGE, PASS ATHLONE PARK, KINGSWAY HOSPITAL, PROCEED ALONG R102, PASS AMANZIMTOTI, WARNER BEACH, DOONSIDE, TURN AROUND AT THE WINKELSPRUIT TESTING CENTRE, ALONG R102, BECOMING KINGSWAY, INTO PROSPECTON ROAD, LEFT OLD MAIN ROAD, RIGHT JADWAT STREET INTO RANK.



LGKZNG27-2018-OCT

REGION: ALL

12.6 5. GOLOKODO RESERVE TO ISIPINGO

FROM ISIPINGO TAXI RANK ON JADWAT STREET, TURN RIGHT OLD MAIN ROAD, TURN RIGHT M35, PASSING MALUKAZI TOWNSHIP, PROCEED ALONG M35, PASSING AMATSHE AMHLOPHE RESERVE, NKONKA RESERVE, NSIMBINI POLICE STATION, TURN LEFT GOLOKODO HIGHWAY, PASS GOLOKODO SCHOOL, TURN LEFT INTO ENHLE HIGH SCHOOL, TURN AROUND AT ANGLICAN CHURCH, RETURN TO ISIPINGO RANK ON THE SAME ROUTE.



LGKZNG27-2018-OCT

REGION: ALL

Application Number: APP0104091

Applicant: MW MCINEKA ID NO. 7511095162086

3)

7)

Association: FOLWENI TAXI ASSOCIATION

Existing Licence Holder: NOT APPLICABLE **ID NO. NOT APPLICABLE**

Type of application: NEW OPERATING LICENCE

9) Vehicle Type: MINIBUS

11) Region: NINGIZMU 1

Gazette Number: LGKZNG27-2018-OCT 2)

4) **Applicant Address:** P O BOX 222219 **ISIPINGO** KWA-ZULU NATAL 4110

Existing Licence Holder Address: NOT APPLICABLE

8) **Operating Licence Number: NOTAVAILABLE**

10) 1 X 15 (SEATED) + 0 (STANDING)

12.1 FOLWENI TO DURBAN

STARTING POINT ON D994, PASSING DEPARTMENT OF AGRICULTURE, NJAPHA STORE, ZAMAKAHLE STORE, CHARLES SABLEO HIGH SCHOOL, NATHANIEN HP SCHOOL, TURN RIGHT R603, LEFT M35, LEFT OLD MAIN ROAD, INTO JEFFELS ROAD, INTO WILCOX ROAD, PASS TRADE CENTRE, RIGHT R102/PROSPECTO ROAD, LEFT N2, LEFT INTO M4, LEFT MOORE ROAD, RIGHT WARWICK AVENUE, INTO UNIVERSITY AVENUE AND PROCEED TO THE UNIVERSITY CAR PARK RANK.

RETURN TRIP

FROM UNIVERSITY AVENUE, TURN RIGHT LANCERS ROAD, LEFT WILLS ROAD, LEFT SYRINGA ROAD, LEFT BEREA ROAD, INTO WEST STREET, RIGHT PARK STREET, INTO M4 / INKOSI ALBERT LUTHULI HIGHWAY, LEFT N2, PASS DURBAN INTERNATIONAL AIRPORT, TURN RIGHT PROSPECTON ROAD, LEFT WILCOX ROAD, INTO JEFFELS ROAD, RIGHT M35, PASSING MALUKAZI TOWNSHIP, AFTER MBHOKODWENI BRIDGE, PICK AND DROP OFF PASSENGERS, LEFT NDABEZITHA ROAD AND RANK AT FOLWENI TAXI RANK.

12.2 2. FOLWENI TO JACOBS.

> FROM FOLWENI TAXI RANK ON NDABEZITHA ROAD, PROCEED ALONG NDABEZITHA ROAD, TURN RIGHT M35, TURN LEFT TO OLD MAIN ROAD, INTO JEFFELS ROAD, INTO WILCOX ROAD, PASS TRADE CENTRE, TURN RIGHT TO PROSPECTON ROAD, TURN LEFT INTO N2, PASS DURBAN INTERNATIONAL AIRPORT, LEFT INTO INKOSI ALBERT LUTHULI HIGHWAY, TURN OFF MEREWENT, RIGHT DURANTA ROAD, TÚRN LEFT LANSDOWNE ROAD, RIGHT LERWICK ROAD, LEFT CHAMBERLAIN ROAD, LEFT BLUFF ROAD, TURN RIGHT BLAFOUR ROAD, PROCEED STRAIGHT THEN TURN LEFT INTO TEAKWOOD ROAD, INTO JACOBS ROAD, TURN AROUND AT THE M4 INTERCHANGE, BACK ALONG BALFOUR ROAD, RIGHT INTO QUALITY STREET, LEFT M4 / INKOSI ALBERT LUTHULI HIGHWAY, LEFT N2, RIGHT PROSPECTON ROAD, LEFT OLD MAIN ROAD, RIGHT TO JADWAT STREET, INTO ISIPINGO TAXI RANK.

12.3 3. FOI WENI TO PROSPECTON.

> FROM AN APPROVED TAXI RANK IN FOLWENI, PROCEED ALONG NDABEZITHA ROAD, TURN RIGHT M35, PROCEED ALONG M35. LEFT INTO OLD MAIN ROAD. TURN RIGHT JEFFELS ROAD. INTO JOYNER ROAD. PASS TOYOTA COMPANY, TURN LEFT TO THE AVENUE EAST, TURN RIGHT PROSPECTON ROAD, LEFT OLD MAIN ROAD, RIGHT JADWAT STREET, TO AN APPROVED RANK AT ISIPINGO.

12.4 FROM ISIPINGO RANK ON JADWAT STREET, RIGHT OLD MAIN ROAD, TURN RIGHT TO M35, PROCEED TOWARDS MALUKAZI TOWNSHIP. AFTER PÁSSING MBHOKODWENI BRIDGE, DROPPING AND PICKING OF PASSENGERS GOING TO FOLWENI, PASSING EMATSHENI AMHLOPHE, NSIMBINI, POLICE STATION, NKONKA RESERVE, DODOZA RESERVE, FOLWENI GARAGE, FOLWENI POLICE STATION, TURN LEFT NDABEZITHA ROAD, INTO FOLWENI TAXI RANK AND RETURN BACK ON THE SAME ROUTE.

12.5 4. FOLWENI TO WINKELSPRUIT.

> FROM FOLWENI TAXI RANK, PROCEED ALONG NDABEZITHA ROAD, RIGHT TO M35, LEFT OLD MAIN ROAD, TURN RIGHT JEFFELS ROAD, INTO JOYNER ROAD, TURN RIGHT INTO KINGSWAY, OVER MBHOKODWENI BRIDGE, PASS ATHLONE PARK, KINGSWAY HOSPITAL, PROCEED ALONG R102, PASS AMANZIMTOTI, WARNER BEACH, DOONSIDE, TURN AROUND AT THE WINKELSPRUIT TESTING CENTRE, ALONG R102, BECOMING KINGSWAY, INTO PROSPECTON ROAD, LEFT OLD MAIN ROAD, RIGHT JADWAT STREET INTO RANK.



LGKZNG27-2018-OCT

REGION: ALL

12.6 5. GOLOKODO RESERVE TO ISIPINGO

FROM ISIPINGO TAXI RANK ON JADWAT STREET, TURN RIGHT OLD MAIN ROAD, TURN RIGHT M35, PASSING MALUKAZI TOWNSHIP, PROCEED ALONG M35, PASSING AMATSHE AMHLOPHE RESERVE, NKONKA RESERVE, NSIMBINI POLICE STATION, TURN LEFT GOLOKODO HIGHWAY, PASS GOLOKODO SCHOOL, TURN LEFT INTO ENHLE HIGH SCHOOL, TURN AROUND AT ANGLICAN CHURCH, RETURN TO ISIPINGO RANK ON THE SAME ROUTE.



LGKZNG27-2018-OCT

REGION: ALL

Application Number: APP0104108

Applicant: A WILLIAMS ID NO. 6106060268082

3)

Association: CITY TAXI OWNERS ASSOCIATION

2) Gazette Number: LGKZNG27-2018-OCT

4) **Applicant Address:** 14 ASH ROAD

MANOR

PIETERMARITZBURG KWA-ZULU NATAL

3201

Existing Licence Holder: NOT APPLICABLE 5) 6) **Existing Licence Holder Address: ID NO. NOT APPLICABLE**

NOT APPLICABLE

7) Type of application: NEW OPERATING LICENCE Operating Licence Number: LKNKZN0149229 8)

Vehicle Type: MINIBUS TAXI 1 X 9-16 (SEATED) + 0 (STANDING)

11) Region: UMGUNGUNDLOVU

12.1 ROUTE DURBAN

INBOUND (FORWARD)

FROM (ORIGIN): RETIÉF STREET RANK NO.3-CHURCH STREET TO PIETERMARITZ (KPC0038) VIA: RÈTIEF, PRINCE, GEORGE, GARFIEL, CHURCH, RETIEF, PRINCE ALFRED, ECHÒ, OHRTMANN, N3

TO (DESTINATION): DURBAN

OUTBOUND (RETURN) FROM (ORIGIN): DURBAN

VIA: N3, CHURCH, RETIEF

TO (DESTINATION): RETIRF STREET RANK NO.3-CHURCH TO PIETERMARITZ (KPX0038)

12.2 **ROUTE DURBAN**

INBOUND (FORWARD)

FROM (ORIGIN): RETIÉF STREET RANK NO.3-CHURCH STREET TO PIETERMARITZ (KPC0038) VIA: RETIEF, PRINCE, GEORGE, GARFIEL, CHURCH, RETIEF, PRINCE ALFRED, ECHO, OHRTMANN, N3

TO (DESTINATION): DURBAN

OUTBOUND (RETURN)

FROM (ORIGIN): DURBAN VIA: N3, CHURĆH, RETIEF

TO (DESTINATION): RETIRF STREET RANK NO.3-CHURCH TO PIETERMARITZ (KPX0038)



LGKZNG27-2018-OCT

REGION: ALL

Gazette Number: LGKZNG27-2018-OCT

1) Application Number: APP0104115

Applicant: A WILLIAMS
 ID NO. 6106060268082

Association: CITY TAXI OWNERS ASSOCIATION

4) Applicant Address:

14 ASH ROAD MANOR

PIETERMARITZBURG KWA-ZULU NATAL

320

2)

5) Existing Licence Holder: NOT APPLICABLE

ID NO. NOT APPLICABLE

6) Existing Licence Holder Address:

NOT APPLICABLE

7) Type of application: NEW OPERATING LICENCE

Vehicle Type: MINIBUS TAXI

8) Operating Licence Number:

LGKZN0403001393

10) 1 X 9-16 (SEATED) + 0 (STANDING)

11) Region: UMGUNGUNDLOVU

DURBAN INBOUND (FORWARD) FROM (ORIGIN): RETIEF STREET RANK NO.3-CHURCH STREET TO PIETERMARITZ (KPC0038) VIA: RETIEF, PRINCE, GEORGE, GARFIEL, CHURCH, RETIEF, PRINCE ALFRED, ECHO, OHRTMANN, N3 TO (DESTINATION): DURBAN OUTBOUND (RETURN) FROM (ORIGIN): DURBAN VIA: N3, CHURCH, RETIEF TO (DESTINATION): RETIRF STREET RANK NO.3-CHURCH TO PIETERMARITZ (KPX0038)

12.2 RETIEF STREET TAXI RANK – DURBAN METRO
INBOUND (FORWARD) FROM (ORIGIN): RETIEF STREET RANK NO.3-CHURCH STREET TO
PIETERMARITZ (KPC0038)VIA: RETIEF, PRINCE, GEORGE, GARRIEL, CHURCH, RETIEF, PRINCE ALFRED,
ECHO, OHRTMANN, N3 TO (DESTINATION)DURBAN
OUTBOUND

(RETURN)FROM (ORIGIN): DURBAN VIA N3, CHURCH, RETIEF TO (DESTINATION): RETIEF STREET RANK NO.3-CHURCH TO PIETERMARITZ (KPX0038).

2)

4)



GAZETTE

LGKZNG27-2018-OCT

REGION: ALL

1) Application Number: APP0104121

3) Applicant: TG KESWA ID NO. 7701126000088

Association: UMZIMKHULU TAXI OWNERS

ASSOCIATION

5) Existing Licence Holder: NOT APPLICABLE

ID NO. NOT APPLICABLE

KWAZULU NATAL 3297

Existing Licence Holder Address: NOT APPLICABLE

Applicant Address:

P O BOX 91

UMZIMKHULU

7) Type of application: NEW OPERATING LICENCE

8) Operating Licence Number: NOTAVAILABLE

Gazette Number: LGKZNG27-2018-OCT

9) Vehicle Type: MINIBUS

11) Region: SISONKE

10) 1 X 14 (SEATED) + 0 (STANDING)

- 12.1 FROM UMZIMKULU TO DESTINATION :HARDING FROM UMZIMKULU TAXI RANK TURN RIGHT JOIN R56 PROCEED AND PASS CLYDESDALE PROCEED AND PASS IBISI TOWNSHIP PROCEED AND PASS RIETVLEI SECONDARY SENIOR SECONDARY SCHOOL PROCEED AND TURN RIGHT TO RIETVLEI TAXI RANK AND HOSPITAL THERE ARE DROP-OFF AND PICK-UPS RETURN BACK AND TURN RIGHT JOIN R56 PROCEED ABND TURN LEFT AT MAGALELA JOIN N2 DROP -OFF AND PICK-UPS PROCEED AND TURN RIGHT JOIN MARCHISON STREET AND CROSS MASGRAVE STREET PROCEED AND TURN LEFT JOIN FIELD STREET TO HARDING TAXI RANK AND RETURN ON THE SAME ROUTE.
- 12.2 FROM: UMZIMKULU TO DESTINATION: MATATIELE FROM UMZIMKULU TAXI RANK TURN RIGHT JOIN R56 PASS CLYDESDALE PROCEED AND PASS IBISI TOWNSHIP, RIETVLEI LOCATION PROCEED AND TURN RIGHT JOIN R56 PASS WIMPY, PROCEED JOIN HOPE STREET PROCEED AND TURN LEFT JOIN R56 PASS CEDAVILLE PROCEED AND TURN RIGHT JOIN MARKET STREET TO MATATIELE TAXI RANK AND RETURN ON THE SAME ROUTE.
- 12.3 FROM UMZIMKHULU TAXI RANK TURN LEFT JOIN R56 PASS IXOPO PROCEED AND PASS RICHMOND PROCEED AND PASS THORNVILLE PROCEED AND JOIN ALEXANDER PROCEED TURN LEFT JOIN CHIEF ALBERT STREET PROCEED TURN RIGHT JOIN LANGALIBALELE STREET PROCEED TURN LEFT JOIN BOSCHOF TURN LEFT TO SHOPRITE PIETERMARITZBURG TAXI RANK AND RETURN ON THE SAME ROUTE.
- 12.4 UMZIMKHULU TO DURBAN

UMZIMKHULU TAXI RANK TURN LEFT JOIN R56 PROCEED PASS IXOPO PASS RICHMOND PROCEED AND TURN RIGHT JOIN UMLAAS ROAD AND JOIN N3 PASS CAMPERDOWN PASS MARIAN HILL TOLL PLAZA PROCEED AND TURN LEFT TO M1 RICHMOND ROAD OFF RAMP TURN LEFT TO RICHMOND ROAD PROCEED JOIN M31 OLD MAIN ROAD (DROP OFF) AND PROCEED AND TURN RIGHT TO CROMPTON ROAD TURN LEFT TO M13 PROCEED AND TURN RIGHT TO BEREA ROAD JOIN WEST STREET AND TURN LEFT TO BROOK ROAD AND TURN TO DURBAN THEATRE LANE TAXI RANK.

PINETOWN ALTERNATIVE ROUTE:FROM UMZIMKULU TAXI RANK TURN RIGHT JOIN R56 PASS IXOPO,PASS RICHMOND TURN RIGHT TO UMLAAS ROAD JOIN N3 TAKE M13 OFF RAMP PROCEED ON M13 TURN LEFT TO M31 OLD MAIN ROAD (DROP OFF PROCEED AND TURN RIGHT TO CROMPTON TURN LEFT TO M13 JOIN N3 PROCEED TURN RIGHT TO BEREA ROAD JOIN WEST STREET AND TURN LEFT TO BROOK ROAD AND TURN RIGHT TO DURBAN THEATRE LANE TAXI RANK.

RETURN ROUTE:FROM THEATRE LANE TAXI RANK JOIN WEST STREET TURN LEFT TO RUSSELL STREET TURN LEFT TO PINE STREET JOIN N3 PASS MARIAN HILL,PASS CAMPER DOWN TURN LEFT TO UMLAAS ROAD TURN LEFT TO R56 PASS RICHMOND PASS IXOPO PROCEED TURN RIGHT TO UMZIMKHULU TAXI RANK.

FROM UMZIMKULU TAXI RANK TURN RIGHT JOIN R56 PASS CLYDESDALE LOCATION PROCEED AND PASS IBISI LOCATION PROCEED AND PASS RIETVLEI LOCATION AND HOSPITAL PROCEED AND TURN LEFT JOIN N2 PASS MT. AYLIFF PASS MT. FRERE. THERE ARE DROP OFFS, PASS QUMBU. THERE ARE DROP OFFS PROCEED AND PASS TSOLO BRANCH PROCEED PASS NORTH CREST CROSS UMTATA BRIDGE PROCEED AND TURN RIGHT. JOIN EAGLE STREET TO UMTATA MAIN TAXI RANK AND RETURN ON THE SAME ROUTE.



LGKZNG27-2018-OCT

REGION: ALL

- 12.6 FROM UMZIMKHULU TAXI RANK TURN RIGHT JOIN R56 PROCEED AND PASS CLYDESDALE PASS MABHOLIDI BRANCH AND THERE ARE DROP-OFFS & PICK-UPS PASS STRAL HOEK BRANCH (DROP-OFF & PICK-UPS) PROCEED TO ELUTHUMENI THERE ARE (DROP-OFFS & PICK UPS) PROCESS TO KWAZULU AND SLOVAS (DROP-OFFS & PICK-UPS) PROCESS TO DUZE & S.DAMOYI THERE ARE (DROP-OFFS & PICK-UPS) PROCEED AND CROSS MATUGULU BRIDGE, TO MLOZANA (DROP-OFFS & PICK-UPS) PROCEED AND CROSS IBISI LOCATION TO ESIMPINTSHWENI & ESIHLAHLENI (DROP-OFFS & PICK-UPS) PROCEED & CROSS ELUCINGWENI BRIDGE TO KOKSHILL STOP (DROP-OFF & PICKUPS) PROCEED TO KWANKOSI STOP (DROP-OFF & PICKUPS) PROCEED TO KWANKOSI STOP (DROP-OFFS & PICK-UPS) PROCESS & PASS GRAVE YARD TO PHOLAPAKI & MAHOBE BRANCH (DROP-OFFS & PICK-UPS) PROCESS AND PASS KWANOBILA SCHOOL & RIETVLEI J.S.S. PROCEED AND CROSS DONKERHOEK BRIDGE & PASS BRIDGE PASS ERHAWUKA BRANCH TURN RIGHT TAXI RANK AND RETURN ON THE SAME ROUTE 12.7 FROM UMZIMKHULU TAXI RANK TURN LEFT JOIN R56 PROCEED AND PASS CARISBROOK STATION PROCEED AND PASS AND HOPEWELL BRANCH AND TURN LEFT JOIN MARGARET STREET PASS IXOPO
- HIGH SCHOOL PROCEED AND PASS KFC AND TURN RIGHT TO IXOPO TAXI RANK AND RETURN ONTHE ROUTE.

 N.B:THERE ARE PICK-UPS AND DROP-OFFS ALONG THE WAY.

 12.8 DEPART FROM RIVERSIDE TO DESTINATION HARDING FROM UMZIMKULU (RIVERSIDE) TAXI RANK PROCEED AND PASS NYANISWENI LOCATION CROSS RAILWAY LINE PROCEED AND PASS SIDIKIDENI LOCATION, PROCEED AND PASS EGITON LOCATION, PROCEED AND PASS BHISHOBHI TRIBAL ALLEHORITY RECOFFED AND PASS TAMA STORE PROCEED AND PASS BHISHOBHI TRIBAL
- PROCEED AND PASS NYANISWENI LOCATION CROSS RAILWAY LINE PROCEED AND PASS SIDIKIDENI LOCATION, PROCEED AND PASS EGITON LOCATION, PROCEED AND PASS BHISHOBHI TRIBAL AUTHORITY PROCEED AND PASS ZAMA STORE AND CROSS MARHEWINI BRIDGE PROCEED AND PASS NOMARHANJANA LOCATION PROCEED AND PASS MAKANGALA LOCATION, DONTSU MLENZANA PROCEED TURN LEFT TO SINGISI FOREST PRODUCT PASS MPHURHU PLANTATION, NGUNJINI, NJUNGA, SEKELAN NCAMBELE KWAMADLATHU FARM, REDSDALE LOCATION, KWAFILE LOCATION LANGEWAGHT PLANTATION PROCEED TO NGQUMARHENI JUCTION TURN LEFT JOIN R56 PROCEED AND PASS MDLANTSIMBI FOREST AND THEN PASS ENGELE FOREST AND PASS MAGALELA SERVICE STATION TURN RIGHT JOIN N2 PROCEED AND PASS FOREST PLANTATION AND PASS GUY SAWMILL PROCEED AND PASS WEZA JUNCTION PROCEED AND TURN RIGHT JOIN MURCHISON PROCEED AND CROSS STOP STREET, CROSS MUSGRAVE STREET PROCEED AND TURN LEFT JOIN FIELD STREET TO HARDING TAXI RANK AND RETURN ON THE SAME ROUTE.

 NB:THERE ARE PICK UPS AND DROP OFFS ALONG THE WAY.
- 12.9 FROM:UMZIMKULU RIVERSIDE TO DESTINATION:PIETERMARITZBURG FROM UMZIMKULU RIVERSIDE TAXI RANK JOIN T8 ROAD PROCEED AND PASS CREIGHTON PROCEED AND JOIN R612 PROCEED AND JOIN R56 PROCEED AND PASS RICHMOND PROCEED AND JOIN ALEXANDER ROAD PROCEED AND TURN LEFT JOIN CHIEF ALBERT LUTHULI STREET TURN RIGHT JOIN LANGALIBALELE STREET TURN LEFT JOIN BOSCHOFF STREET TURN LEFT TO PIETERMARIZBURG TAXI RANK AND RETURN ON THE SAME BOUTE
- 12.10 FROM UMZIMKULU RIVERSIDE TO DESTINATION: DURBAN FROM UMZIMKULU RIVERSIDE TAXI RANK JOIN T8 PROCEED PASS CREIGHTON AND JOIN R612 TURN RIGHT PROCEED PASS R612 TURN RIGHT PROCEED PASS IXOPO TURN LEFT JOIN R56 PROCEED PASS RICHMOND PROCEED AND TURN TO UMLAZI ROAD PROCEED AND JOIN N3 AND PASS COMPERDOWN PROCEED AND TURN LEFT TO RICHMOND ROAD DROP-OFF AND PROCEED TURN RIGHT TO CROMPTON ROAD, TURN LEFT TO M13 PROCEED TO JOIN N3 PROCEED TURN RIGHT TO BEREA ROAD AND TURN LEFT JOIN WEST STREET TURN LEFT TO DURBAN THEATRE LANE AND RETURN ON THE SAME ROUTE.

 NB.THERE ARE DROP OFFS ALONG THE WAY.
- 12.11 UMZIMKULU(RIVERSIDE) TO DESTINATION: UMZIMKULU TAXI RANK FROM UMZIMKULU RIVERSIDE TAXI RANK JOIN T8 ROAD PROCEED AND PASS MALENE SAW MILL PROCEED AND CROSS NGWANGWANE BRIDGE PROCEED AND PASS SANYONGWANA HIGH SCHOOL PROCEED AND CROSS UMZIMKULU BRIDGE PROCEED PASS MONDI, CREIGHTON PROCEED TURN RIGHT JOIN T52 PROCEED AND PASS MAHEHLE LOCATION PROCEED AND PASS NCOMANI HIGH SCHOOL PROCEED AND TURN RIGHT TO JOIN R56 AND TURN RIGHT TO UMZIMKULU TAXI RANK AND RETURN ON THE SAME ROUTE.
- 12.12 UMZIMKULU (RIVERSIDE) TO DESTINATION:IXOPO FROM UMZIMKULU RIVERS TAXI RANK JOIN T8
 ROAD PROCEED AND PASS MALENGE SAW MILL PROCEED AND CROSS NGWANGWANE BRIDGE
 PROCEED AND PASS SONYONGWANA HIGH SCHOOL PROCEED AND CROSS UMZIMKULU BRIDGE
 PROCEED AND PASS MONDI PROCEED AND PASS CREIGHTON PROCEED AND PASS MEALIES
 FACTORY JOIN R612 PROCEED AND PASS TREATED TIMBER PROCEED AND PASS ESKOM PROCEED
 CLOVER SA PROCEED AND TURN RIGHT JOIN MARGARET ROAD AND TURN LEFT TO IXOPO TAXI RANK
 AND RETURN ON THE SAME ROUTE.NB:THERE ARE PICK-UPS AND DROP-OFFS ALONG THE WAY.



LGKZNG27-2018-

REGION: ALL

Application Number: APP0104135

Applicant: LB JOBE ID NO. 7001075435082

3)

Association: NOT AVAILABLE

Existing Licence Holder: NOT APPLICABLE 5)

Type of application: NEW OPERATING LICENCE 7)

9)

Vehicle Type: OTHER 11) Region: UMKHANYAKUDE

ID NO. NOT APPLICABLE

Existing Licence Holder Address: NOT APPLICABLE

Operating Licence Number: NOTAVAILABLE 8)

1 X 0 (SEATED) 10)

FROM MATHAYINI AREA P334 ROAD PICK UP LEARNERS PROCEED TO JEVU HIGH SCHOOL DROP OFF 12.1 LEARNERS PROCEED TO HHOYE SECONDARY SCHOOL DROP OFF LEARNERS TURN RIGHT TO NKULISWENI PRIMARY SCHOOL DROP OFF LEARNERS. USE THE SAME ROUTE IN THE AFTERNOON BACK HOME.

This gazette is also available free online at www.gpwonline.co.za

OCT

2) Gazette Number: LGKZNG27-2018-OCT

4) **Applicant Address:** MATHAYINI AREA **JOZINI**

KWAZULU-NATAL

3969



LGKZNG27-2018-OCT

REGION: ALL

Application Number: APP0104136

3) Applicant: KE XULU ID NO. 7707175813081

Association: NOT AVAILABLE

2) Gazette Number: LGKZNG27-2018-OCT

4) Applicant Address: OHLAWINI AREA

JOZINI

KWAZULU-NATAL

3969

5) Existing Licence Holder: NOT APPLICABLE

ID NO. NOT APPLICABLE

Existing Licence Holder Address: 6)

Operating Licence Number: NOTAVAILABLE

NOT APPLICABLE

Type of application: NEW OPERATING LICENCE 7)

1 X 0 (SEATED)

8)

10)

Vehicle Type: OTHER 9)

11) Region: UMKHANYAKUDE

FROM OHLAWINI AREA PICK UP LEARNERS PROCEED STRAIGHT TO OHLAWINI PRIMARY SCHOOL DROP OFF LEARNERS. USE THE SAME ROUTE IN THE AFTERNOON BACK HOME. 12.1



LGKZNG27-2018-OCT

REGION: ALL

1) Application Number: APP0104137

Applicant: MS KUNENE ID NO. 6802090696082

3)

Association: NOT AVAILABLE

ID NO. NOT APPLICABLE

2) Gazette Number: LGKZNG27-2018-OCT

Operating Licence Number: NOTAVAILABLE

4) Applicant Address: NONDABUYA AREA

JOZINI

KWAZULU-NATAL

3969

Existing Licence Holder: NOT APPLICABLE

6) Existing Licence Holder Address:

NOT APPLICABLE

7) Type of application: NEW OPERATING LICENCE

10) 1 X 0 (SEATED)

9) Vehicle Type: OTHER

11) Region: UMKHANYAKUDE

12.1 FROM NONDABUYA AREA PICK UP LEARNERS, OPHONDWENI PICK UP PROCEED TO OPHONDWENI PRIMARY SCHOOL DROP OFF LEARNERS. USE THE SAME ROUTE IN THE AFTERNOON BACK HOME.

8)



LGKZNG27-2018-OCT

REGION: ALL

1) Application Number: APP0104139

3) Applicant: BA MATHE ID NO. 6606275317087

Association: NOT AVAILABLE

2) Gazette Number: LGKZNG27-2018-OCT

4) Applicant Address: MKHONJENI AREA JOZINI

KWAZULU-NATAL

3969

5) Existing Licence Holder: NOT APPLICABLE

ID NO. NOT APPLICABLE

6) Existing Licence Holder Address:

NOT APPLICABLE

7) Type of application: NEW OPERATING LICENCE

8) Operating Licence Number: NOTAVAILABLE

9) Vehicle Type: OTHER 10) 1 X 0 (SEATED)

11) Region: UMKHANYAKUDE

12.1 FROM MKHONYENI AREA PICK UP LEARNERS PROCEED STRAIGHT PASS JOZINI MALL TO JOZINI PRIMARY SCHOOL PROCEED TO JURIE STEYN CHRISTIAN ACADEMY DROP OFF LEARNERS PROCEED TO JOZINI TOP TOWN TO SINETHEZEKILE COMBINED SCHOOL DROP OFF LEARNERS PROCEED TO NETHEZEKA PRIMARY SCHOOL DROP OFF LEARNERS. USE THE SAME ROUTE IN THE AFTERNOON BACK HOME.



LGKZNG27-2018-OCT

REGION: ALL

Application Number: APP0104140

3) Applicant: SP NTSHIZA ID NO. 7012095347082

Association: LINDELANI TAXI ASSOCIATION

Existing Licence Holder: NOT APPLICABLE

ID NO. NOT APPLICABLE

Gazette Number: LGKZNG27-2018-OCT 2)

4) **Applicant Address:** C 6788 NTUZUMA T/SHIP **DURBAN** KWA-ZULU NATAL 4071

Existing Licence Holder Address:

NOT APPLICABLE

7) Type of application: NEW OPERATING LICENCE

9) Vehicle Type: MINIBUS 11) Region: GREATER NORTH 8) **Operating Licence Number:** LGKZN1403000110

1 X 15 (SEATED) + 0 (STANDING) 10)

12.1 AI TERNATIVEI Y

FROM SOLDIERS WAY TAXI RANK, RIGHT INTO FIELD STREET, LEFT INTO LEOPOLD STREET, ALONG LEOPOLD STREET, INTO CANNONGATE ROAD, INTO THE N3, WESTBOUND, ALONG THE N3, INTO THE ON- RAMP TO THE N2, ALONG THE N2, LEFT INTO INANDA ROAD OFF RAMP, LEFT INTO INANDA ROAD (M21), INTO INANDA HIGHWAY AND CONTINUE AS PER ANY OF THE ABOVE ROUTES.

12.2 LINDELANI TO POINT

INANDA ROAD (M21), INTO INANDA HIGHWAY, BACK INTO INANDA ROAD (M21), INTO SEA COW LAKE ROAD, RIGHT INTO NORTH COAST ROAD, INTO UMGENI ROAD(R102), LEFT INTO ARGYLE ROAD, RIGHT INTO BRICKHILL ROAD, INTO POINT, INTO POINT ROAD, RIGHT INTO BAY TERRACE, RIGHT INTO STANGER STREET, LEFT INTO ORDNANCE ROAD, LEFT INTO SOLDIERS WAY, RIGHT INTO QUEEN STREET, RIGHT INTO FIELD STREET, AND PROCEED TO SOLDIERS WAY TAXI RANK, OR LEFT INTO LEOPOLD STREET, RIGHT INTO WARWICK AVENUE, LEFT INTO ETNA LANE AND PROCEED TO WARWICK AVENUE/CANONGATE ROAD TAXI RANK

12.3 FROM AN INFORMAL RANK (KWANDLANZI) ON NEW ROAD, ALONG NEW ROAD, LEFT INTO VXAMU AVENUE, OR, (RIGHT INTO DUKUZA STREET, LEFT INTO STREET NO.106604), RIGHT INTO STREET NO.106487, ALONG STREET NO.106487, TURN RIGHT INTO STREET NO.106585, INTO STREET NO.106583, RIGHT INTO INGCEBO DRIVE, LEFT INTO NEWLANDS EXPRESS WAY, RIGHT INTO KHANGELA STREET, ALONG KHANGELA STREET, RIGHT INTO NEWLANDS EXPRESS WAY, LEFT INTO CASTLEHILL DRIVE, LEFT INTO HILLDALE DRIVE, RIGHT INTO BRIARDALE DRIVE, RIGHT INTO INANDA ROAD (M21).FROM AN INFORMAL RANK (KWANDLANZI) LINDELANI ON NEW ROAD, ALONG NEW ROAD, LEFT INTO NEWLANDS EXPRESS WAY, TURN RIGHT INTO AN UNNAMED ROAD TO THE QUARRY, ALONG THIS ROAD PASSING THE ROAD TO EMOLWENI CEMETERY, CONTINUE UNTIL THE QUARRY AND RETURN ALONG THE SAME ROUTE TO NEWLANDS EXPRESS WAY, TURN RIGHT INTO NEWLANDS EXPRESS WAY, TURN RIGHT INTO DUKUZA ROAD, TURN RIGHT INTO NEWLANDS EXPRESS WAY, LEFT INTO KHANGELA STREET, ALONG KHANGELA STREET, RIGHT INTO NEWLANDS EXPRESS WAY, LEFT INTO CASTLEHILL DRIVE, LEFT INTO HILLDALE DRIVE, RIGHT INTO BRIADALE DRIVE, RIGHT INTO INANDA ROAD (M21).1.3 FORWARD ROUTE FROM INFORMAL TAXI RANK ON DUKUZA STREET LINDELANI NEAR NEWLANDS EXPRESS WAY (DIRT ROAD), ALONG DUKUZA STREET, INTO VXAMU AVENUE, RIGHT INTO STREET NO 106487, ALONG STREET NO 106487, TURN RIGHT INTO STREET NO 106585, INTO STREET NO 106583, RIGHT INTO INGCEBO DRIVE, LEFT INTO NEWLANDS EXPRESS WAY, RIGHT INTO KHANGELA STREET, ALONG KHANGELA STREET, RIGHT INTO NEWLANDS EXPRESS WAY, LEFT INTO CASTLEHILL DRIVE, LEFT INTO HILLDALE DRIVE, RIGHT INTO BRIADALE DRIVE, RIGHT INTO INANDA ROAD (21)

NB ALL THE ROUTES BELOW ORIGINATE FROM THE ABOVE STARTING POINTS.

ALTERNATE ROUTE:

FORWARD ROUTE

INANDA ROAD (M21), INTO INANDA HIGHWAY, BACK INTO INANDA ROAD (M21), INTO SEA COWA LAKE ROAD, RIGHT INTO NORTH COAST ROAD, INTO UMGENI ROAD (R102), INTO SOLDIERS WAY TAXI RANK, OR FIELD STREET, LEFT INTO LEOPOLD STREET, RIGHT INTO WARWICK AVENUE, LEFT INTO ETNA LANE PROCEEDING TO WARWICK AVENUE/CANONGATE ROAD TAXI RANK. FORWARD ROUTE

INANDA ROAD (M21), INTO INANDA HIGHWAY, BACK INTO INANDA ROAD (M21), RIGHT INTO AN ON RAMP TO THE N2, LEFT INTO NEW UMGENI ROAD (M19), ALONG M19, RIGHT INTO ALPINE ROAD (M10), INTO BRICKFIELD ROAD, RIGHT INTO RANDLES ROAD, LEFT INTO AN ON RAMP TO THE N3, EASTBOUND, ALONG THE N3, INTO COMMERCIAL RAO, LEFT INTO FIELD STREET, AND PROCEED TO SOLDIERS WAY TAXI RANK, OR ALONG FIELD STREET, LEFT INTO LEOPO.



LGKZNG27-2018-OCT

REGION: ALL

12.4 FROM LINDELANI TAXI RANK, ALONG THE ROUTES DESCRIBED IN ABOVE, INTO NEWLANDS EXPRESS WAY, LEFT INTO MPANGELE ROAD, ALONG MPANGELE ROAD, LEFT INTO MALANDELA ROAD, ALONG MALANDELA ROAD, RIGHT INTO THE ON-RAMP TO KWAMASHU HIGHWAY (M25), ALONG M25 INTO R102, LEFT INTO RINALDO ROAD, LEFT INTO UMHLANGA ROCKS DRIVE, ALONG UMHLANGA ROCKS DRIVE (M12), INTO LIGHTHOUSE ROAD, LEFT INTO TANAGER WAY AND PROCEED TO AN APPROVED TAXI RANK ON TANAGER WAY DIRECT AND RETURN ALONG THE SAME ROUTE IN REVERSE ALTERNATE

KWAMASHU HIGHWAY (M25), LEFT INTO THE ON-RAMP TO THE NATIONAL ROUTE (N2), ALONG THE N2, LEFT INTO THE OFF-RAMP TO M41, RIGHT INTO M41, ALONG M41, LEFT INTO UMHLANGA ROCKS DRIVE OFF-RAMP, TURN LEFT INTO UMHLANGA ROCKS DRIVE, ALONG UMHLANGA ROCKS DRIVE, TURN RIGHT INTO LIGHTHOUSE ROAD, LEFT INTO TANAGER WAY AND PROCEED TO THE APPROVED TAXI RANK ON TANAGER WAY DIRECT AND RETURN ALONG THE SAME ROUTE IN REVERSE.

12.5 LINDELANI TO PINETOWN.

FROM INANDA ROAD (M21), INTO INANDA HIGHWAY, BACK INTO INANDA ROAD (M21), RIGHT INTO THE ON-RAMP TO THE N2, RIGHT INTO UMGENI ROAD (M19), ALONG M19,, TURN RIGHT INTO BLAIR ATHOLL ROAD (M32), INTO SHEPSTONE ROAD (M32), OR LEFT INTO CHELSEA AVENUE. LEFT INTO ESCOM ROAD, RIGHT INTO ST. JOHN'S AVENUE, RIGHT INTO OLD MAIN ROAD, LEFT INTO CROMPTON ROAD, RIGHT INTO HILL STREET AND PROCEED TO THE END POINT DIRECT AND RETURN.

2.2 ALONG THE ABOVE ROUTES, INTO OLD MAIN ROAD, INTO RICHMOND ROAD, RIGHT INTO ALEXANDER ROAD, LEFT INTO ALBERT STREET, RIGHT INTO MALCOLM ROAD, RIGHT INTO CIRCUIT ROAD, INTO KYALAMI ROAD, RIGHT INTO HILLCLIMB ROAD, LEFT INTO TRAFFORD ROAD, RIGHT INTO ALEXANDER ROAD, TO THE END POINT ON ALEXANDER ROAD DIRECT AND RETURN.

- 12.6 LINDELANI TO DURBAN.
 - 1.1 FROM AN INFORMAL RANK (KWANDLANZI), LINDELANI ON NEW ROAD, ALONG NEW ROAD, LEFT INTO VXAMU AVENUE, OR, (RIGHT INTO DUKUZA STREET, LEFT INTO STREET NO.106604), RIGHT INTO STREET NO.106487, ALONG STREET NO.106487, TURN RIGHT INTO STREET NO.106585, INTO STREET NO.106583, RIGHT INTO INGCEBO DRIVE, LEFT INTO NEWLANDS EXPRESS WAY, RIGHT INTO KHANGELA STREET, ALONG KHANGELA STREET, RIGHT INTO NEWLANDS EXPRESS WAY, LEFT INTO CASTLEHILL DRIVE, LEFT INTO HILLDALE DRIVE, RIGHT INTO BRIARDALE DRIVE, RIGHT INTO INANDA ROAD (M21).
 - 1.2 FROM AN INFORMAL RANK (KWANDLANZI), LINDELANI ON NEW ROAD, ALONG NEW ROAD, LEFT INTO NEWLANDS EXPRESS WAY, TURN RIGHT INTO AN UNNAMED ROAD TO THE QUARRY, ALONG THIS ROAD PASSING THE ROAD TO EMOLWENI CEMETRY, CONTINUE UNTIL THE QUARRY AND RETURN ALONG THE SAME ROUTE TO NEWLANDS EXPRESS WAY, TURN RIGHT INTO NEWLANDS EXPRESS WAY, TURN RIGHT INTO NEWLANDS EXPRESS WAY, LEFT INTO KHANGELA STREET, ALONG KHANGELA STREET, RIGHT INTO NEWLANDS EXPRESS WAY, LEFT INTO CASTLEHILL DRIVE, LEFT INTO HILLDALE DRIVE, RIGHT INTO BRIARDALE DRIVE, RIGHT INTO INANDA ROAD (M21).
 - 1.3 FROM AN INFORMAL TAXI RANK ON DUKUZA STREET LINDELANI NEAR NEWLANDS EXPRESS WAY (DIRT ROAD), ALONG DUKUZA STREET, INTO VXAMU AVENUE, RIGHT INTO STREET NO.106487. ALONG STREET NO.106487, TURN RIGHT INTO STREET NO.106585, INTO STREET NO.106583, RIGHT INTO INGCEBO DRIVE, LEFT INTO NEWLANDS EXPRESS WAY, RIGHT INTO KHANGELA STREET, ALONG KHANGELA STREET, RIGHT INTO NEWLANDS EXPRESS WAY, LEFT INTO CASTLEHILL DRIVE, LEFT INTO HILLDALE DRIVE, RIGHT INTO BRIARDALE DRIVE, RIGHT INTO INANDA ROAD (M21).
 - N.B. ALL THE ROUTES BELOW ORIGINATE FROM THE ABOVE STARTING POINTS.

ALTERNATE ROUTE: 1.4 FORWARD ROUTE INANDA ROAD (M21), INTO INANDA HIGHWAY, BACK INTO INANDA ROAD (M21), INTO SEA COW LAKE ROAD, RIGHT INTO NORTH COAST ROAD, INTO UMGENI ROAD (R102), INTO SOLDIERS WAY, RIGHT INTO PINE STREET INTO FIELD STREET AND PROCEED TO SOLDIERS WAY TAXI RANK, OR FIELD STREET, LEFT INTO LEOPOLD STREET, RIGHT INTO WARWICK AVENUE, LEFT INTO ETNA LANE PROCEEDING TO WARWICK AVENUE/CANONGATE ROAD TAXI RANK.

1.5 FROM INANDA ROAD (M21), INTO INANDA HIGHWAY, BACK INTO INANDA ROAD (M21), RIGHT INTO AN ON-RAMP TO THE N2, LEFT INTO NEW UMGENI ROAD (M19), ALONG M19, RIGHT INTO ALPINE ROAD (M10), INTO BRICKFIELD ROAD, RIGHT INTO RANDLES ROAD, LEFT INTO AN ON-RAMP.



LGKZNG27-2018-OCT

REGION: ALL

12.7 FORWARD ROUTE 3 INTO DUKUZA STREET, INTO VXAMU DRIVE, RIGHT INTO IHOLBHE DRIVE, RIGHT INTO ITHENDELE DRIVE, LEFT INTO NTUZUMA ACCESS ROAD, INTO INDUSTRIAL PARK ROAD, LEFT ONTO PHOENIX HIGHWAY, RIGHT INTO PARTHENON STREET, LEFT AND PROCEED TO PHOENIX TAXI RANK DIRECT AND RETURN ALONG THE SAME ROUTE IN REVERSE.

12.8 RETURN.

7.1. DURBAN TO LINDELANI FROM CANONGATE ROAD / WARWICK AVENUE TAXI RANK.

RIGHT INTO ETNA LANE, LEFT INTO WARWICK AVENUE, RIGHT INTO ALICE STREET, LEFT INTO ALBERT STREET, INTO UMGENI ROAD, ALONG UMGENI ROAD, INTO NORTH COAST ROAD, LEFT INTO SEA COW LAKE ROAD, INTO INANDA ROAD (M21), INTO INANDA HIGHWAY, LEFT INTO NEWLANDS WEST DRIVE, ALONG NEWLANDS WEST DRIVE, RIGHT INTO CASTLEHILL DRIVE, LEFT INTO NEWLANDS EXPRESS WAY AND PROCEED TO LINDELANI USING EITHER ROUTE 1.1,1.2,OR 1.3 ABOVE IN REVERSE DIRECTION.

7.2 ALTERNATIVELY.

INANDA ROAD (M21), LEFT INTO BRIADALE DRIVE, LEFT INTO HILLDALE DRIVE, RIGHT INTO CASTLEHILL DRIVE, RIGHT INTO NEWLANDS EXPRESS WAY AND PROVED TO LINDELANI USING ANY OF ROUTES 1.1, 1.2 OR 1.3 IN REVERSE.

12.9 RETURN.

7.3 FROM CANONGATE ROAD / WARWICK AVENUE TAXI RANK.

RIGHT INTO ETNA LANE, LEFT INTO WARWICK AVENUE, RIGHT INTO ALICE STREET, RIGHT INTO ALICE STREET, RIGHT INTO MARKET ROAD, RIGHT INTO LEOPOLD STREET, INTO CANONGATE ROAD, INTO THE WESTERN FREEWAY (N3), INTO THE ON- RAMP TO THE N2, ALONG THE N2, LEFT INTO THE OFFRAMP TO INANDA ROAD, LEFT INTO INANDA ROAD (M21, INTO INANDA HIGHWAY, AND PROCEED AS PER THE RETURN ROUTE 7.1 AND ALTERNATIVE ROUTE 7.2 ABOVE.

12.10 LINDELANI TO ISIPINGO

FROM LINDELANI TAXI RANK, ALONG THE ROUTES WITHIN LINDELANI AS PER 3,4 AND 5 DESCRIBED ABOVE, INTO INANDA ROAD (M21), INTO INANDA HIGHWAY, INTO INANDA ROAD, TURN RIGHT INTO THE N2 ON-RAMP, INTO THE N2, ALONG THE N2, TURN LEFT INTO PROSPECTON/ISIPINGO OFF-RAMP, TURN RIGHT INTO PROSPECTON ROAD (R102), ALONG PROSPECTON ROAD, TURN LEFT INTO OLD SOUTH COAST ROAD AND PROCEED TO THE APPROVED TAXI RANK IN ISIPINGO CENTRAL BUSINESS DISTRICT DIRECT AND RETURN ALONG THE SAME ROUTE IN REVERSE.



LGKZNG27-2018-OCT

REGION: ALL

1) Application Number: APP0104141

 Applicant: T MHLONGO ID NO. 7005165295082

Association: SOBANTU TAXI ASSOCIATION

2) Gazette Number: LGKZNG27-2018-OCT4) Applicant Address:

Applicant Address: P O BOX 3435 PIETERMARITZBURG KWAZULU-NATAL KWA-ZULU NATAL

3200

5) Existing Licence Holder: NOT APPLICABLE

ID NO. NOT APPLICABLE

6) Existing Licence Holder Address:

NOT APPLICABLE

7) Type of application: NEW OPERATING LICENCE

8) Operating Licence Number: LKNKZN0148142

9) Vehicle Type: MINIBUS TAXI 10) 1 X 9-16 (SEATED) + 0 (STANDING)

11) Region: UMGUNGUNDLOVU

12.1 ROUTE 1

SOBANTU -FREEDOM SQUARE

INBOUND(FORWARD)

FROM(Origin): Sobantu Terminus - Sikhosana/Mendi (KPR0195)

Via Sikhosana, return, Sikhosana, Promed, Ohrtmann, Echo, Bulwer, Retief, Church, Old Market

TO(Destination): Freedom Square Rank No.1 Off-Longmarket (KPC007)

OUTBOUND (RETURN)

FROM (Origin): Freedom Square Rank No. 10ff Longmarket (KPC0007)

VIA Longmarket, Retief, Bulwer, Echo, Ohrtmann, Promed,

Sikhosana

TO(Destination):Sobantu Terminus -Sikhosana/Mendi(KPR0195)

12.2 ROUTE 2

SOBANTU -RETIEF STREET

INBOUND (FORWARD)

FROM(ORIGIN): Sobantu Terminus -Sikhosana/Mendi (KPR0195)

Via: Sikhosana,return

Sikhosana, Promed, Ohrtmann, Echo, Bulwer, Retief

TO(Destination):Retief Street Rank No.4-Church to Longmarket

(KPC0049) OUTBOUND(RETURN)

FROM(ORIGIN): Retief Street Tank No.4 Churchto Longmarket

(KPC0049)

VIA: Retief, Bulwer, Ech, Ohrtmann, Promed, Sikhosana

To(DESTINATION): Sobantu Terminus-Sikhosana/Mendi (KPR0195)



LGKZNG27-2018-OCT

REGION: ALL

Application Number: APP0104142

3) Applicant: MN NXUMALO ID NO. 6902125884081

Association: NOT AVAILABLE

Existing Licence Holder: NOT APPLICABLE

ID NO. NOT APPLICABLE

Type of application: NEW OPERATING LICENCE

Vehicle Type: OTHER

12.1

7)

11) Region: UMKHANYAKUDE

2) Gazette Number: LGKZNG27-2018-OCT

4) **Applicant Address:** KWAJOBE RESERVE AREA

JOZINI KWAZULU-NATAL 3969

Existing Licence Holder Address:

NOT APPLICABLE

8) **Operating Licence Number: NOTAVAILABLE**

1 X 0 (SEATED) 10)

from kwajobe reserve d1830 road pick up learners proceed to manjomeyane pick up learenrs proceed to ophansi, mthambalala, mkwakweni pick up learners proceed to jozini primary school drop off learners proceed to zinyokeni, kwambuzi, cwezwana, gg and mandonya pick up learners proceed to nethezeka primary school drop off learners and proceed to jurie steyn christein academy drop off, proceed to pixieland creche drop off learners proceed to sinethezekile combined school drop off learenrs. use the same routes afternoon back home.



LGKZNG27-2018-OCT

REGION: ALL

Application Number: APP0104143

3) **Applicant: KS SIMELANE** ID NO. 5907235476083 Association: NOT AVAILABLE 2) Gazette Number: LGKZNG27-2018-OCT

4) **Applicant Address:** P O BOX 490 JOZINI KWAZULU-NATAL

Existing Licence Holder: NOT APPLICABLE **ID NO.** NOT APPLICABLE 5)

Existing Licence Holder Address: NOT APPLICABLE 6)

Type of application: NEW OPERATING LICENCE 7)

Operating Licence Number: NOTAVAILABLE 8)

Vehicle Type: OTHER

10) 1 X 0 (SEATED)

11) Region: UMKHANYAKUDE

12.1 FROM OTHOBOTHINI AREA PICK UP LEARNERS PROCEED TO SNETHEZEKILE SCHOOL DROP OFF LEARNERS. USE THE SAME ROUTE IN THE AFTERNOON BACK HOME.



LGKZNG27-2018-OCT

REGION: ALL

) Application Number: APP0104150

Applicant: S ZUMA
 ID NO. 9206305623088

Association: IMPENDLE TAXI ASSOCIATION

5) Existing Licence Holder: FJ ZUMA

ID NO. 5804305699084

2) Gazette Number: LGKZNG27-2018-OCT

4) Applicant Address: P.O. BOX 1326 HOWICK 3290

6) Existing Licence Holder Address:

245 MBHENSE STREET KWAMEVANA, HOWICK KWAZULU-NATAL KWA-ZULU NATAL

7) Type of application: DECEASED TRANSFER AND NEW 8) OPERATING LICENCE

9) Vehicle Type: MINIBUS TAXI

10) 1 X 9-16 (SEATED) + 0 (STANDING)

Operating Licence Number: LKNKZN018890

11) Region: UMGUNGUNDLOVU

12.1 8. INZINGA TO IMPENDLE

Forward Route

Inzinga Location, Emzumbe operate along (A1886), then turn left into (A1897), turn right into (P129) at the intersection of (A1897, turn right into (P129), at the intersection of (A1891) and (P129), then proceed, turn left into (A1890), leading the Eskhaleni, proceed straight into (A1887), leading to Paninkukhu and Kwa-Nzama Store, proceed till turn right to rejoin (P129), then pass the following locations: EmaRomeni, Nxamalala Tribal Court, Nxamalala Clinic and Lagaju Secondary School, the proceed straight along (P129), till the intersection of (P129) and (P127), prior to cross Inzinga Bridge, then proceed straight into (P127) and then operate as per route (34) to Impendle Taxi Rank

Return Route

From Impendie Taxi Rank, turn right into Mafahleni Street, turn right into (P130), turn right into (P127), then operate as per forward route back to Izinga Location (No restriction on forward and return route)

12.2 13 . GOMANE TO IMPENDLE

Forward Route

From Nhlabamkhosi – Gomane operate along (1351), till proceed into (A1852), then cross the River, turn left into (D1224), proceed till turn right into (P127), proceed straight into (P130), turn left into Mafahleni Street, turn elft into Impendle Taxi Rank to pick up and drop off

Return Route

From Impendle Taxi Rank, urn right into Mafahleni Street, proceed straight and cross (P130) into (D1351) then operate as per forward route back to Nhlabamkhosi – Gomane (No restriction on forward route)

12.3 14. NOVUKA TO IMPENDLE

Forward Route

From Novuka Location operate along (P131), turn right into (P130), proceed till turn right into Mafahleni Street, turn left into Impendle Taxi Rank to pick up and drop off passengers

Return Route

From Impendle Taxi Rank turn right into Mafahleni Street, turn left into (P130), then operate as per forward route back to Novuka Location (No restriction on forward and return route)



LGKZNG27-2018-OCT

REGION: ALL

Application Number: APP0104155

3) Applicant: CD BAYAT ID NO. 5010095157081

Association: TRENANCE PARK MINIBUS TAXI

ASSOCIATION

5) Existing Licence Holder: NOT APPLICABLE

ID NO. NOT APPLICABLE

Gazette Number: LGKZNG27-2018-OCT 2)

4) Applicant Address: 14 ALMOND LANE TRENANCE PARK VERULAM 4340

Existing Licence Holder Address:

NOT APPLICABLE

7) Type of application: NEW OPERATING LICENCE

Vehicle Type: MINIBUS 11) Region: GREATER NORTH 8) Operating Licence Number: LKNKZN0150811

10) 1 X 15 (SEATED) + 0 (STANDING)

12.1 Route 1

9)

Verulam to Trenance Park and return

From Rank no 126 Moss Street turn right into Wick Street proceed straight into Inanda Road, pick and drop turn left into Cottonwood Drive pick and drop at circle turn left onto Madrona Drive, pick and drop turn left into Softwood Drive, pick and drop turn right into Teakwood Drive, pick and drop turn right into Tangerine Street, pick and drop turn left into Madrona Drive, pick and drop left into Cottonwood Drive, pick and drop turn right into Cedar Street, pick up and drop, turn right into Tasman Street, pick and drop, turn left into Cottonwood Drive pick and drop, turn right into Inanda Road pick and drop, turn right into Trenance Drive, pick and drop across Inanda Road (pick and drop) into Oceanwave Road (pick and drop) turn left into Ocean Oyster Road (pick and drop) turn around the Ocean Oyster Road (pick and drop) turn left into Oceanwave (pick and drop) turn left into Sunlark Drive (pick and drop) turn right into Oaklands Drive (pick and drop) turn left into Inanda Road (pick and drop) Inanda Road becoming Wick Street turn left into Moss Street Taxi Rank.

12.2 Route 2

Verulam to Mountview Townships via Glenhaven School, Mountview Secondary & Verulam Industrial Sites and

From Taxi Rank No.126 Moss Street turn right into Wick Street proceed straight into Inanda Road (pick and drop) left into Amora Drive (pick and drop) turn left into Bridgeford Drive (pick and drive) turn around on Bridgeford drive (pick and drop) turn around Bridgeford Drive (pick and drop) Circle into Jacaranda Avenue (pick and drop) turn left into Mountview Drive (pick and drop) turn left into Jacaranda Avenue, across into Inanda Road (pick and drop) proceed into Rosemary Drive (pick and drop) turn right into Canna place (pick and drop) turn right Dianthus (pick and drop) turn left into Larkspur Drive (pick and drop) turn right into Glenhaven Drive (pick and drop) turn left into Russom Street (pick and drop) turn left into Glenair Avenue (pick and drop) turn right into Blueberry Road (pick and drop) turn right into Dianthus Road (pick and drop) turn right into Rosemary Drive (pick and drop) turn right into Fairview Drive (pick and drop) turn right into Todd Street (pick and drop) turn left into Russom Street to Industrial Sites (pick and drop) turn right into Apollo Street (pick and drop) turn left into Eagle Road (pick and drop) turn left into Mission Road (pick and drop) turn right into Colombus Road (pick and drop) turn around on Colombus Road turn right into Russom Street (pick and drop) turn left into Moss Street Rank No. 126.



LGKZNG27-2018-OCT

REGION: ALL

12.3 Route 3

Verulam to Oaklands Townships/ Redcliffe direct and return

From Moss Street Taxi Rank No.126 turn left into Ireland Street (pick and drop) turn right into Todd Street (pick and drop) turn left into Oaklands Drive (pick and drop) turn left into Westbrook Drive (pick and drop) becoming Firwood Road (pick and drop) turn left Sportway (pick and drop) turn right into Oakdrive (pick and drop) turn left into Orchid Drive (pick and drop) turn left into Valleyview (pick and drop) turn left into Redcliff Drive (pick and drop) turn right into Buffelsdraai Road (pick and drop) turn right into Oakford Priory Street (pick and drop) becoming Todd Street (pick and drop) turn left into Ireland Street (pick and drop) turn right into Moss Street Taxi Rank No.126.

12.4 Route 4

Verulam to Everest Heights and return

From Moss Street Taxi Rank No.126 turn left into Ireland Street (pick and drop) turn right into Todd Street (pick and drop) turn right into Himalaya Drive (pick and drop) cross the four wad into Inza Drive (pick and drop) turn around on Inca Drive (pick and drop) turn left into Himalaya Drive (pick and drop) proceed to informal settlements on Himalaya Drive (pick and drop) turn left into Todd Street (pick and drop) turn right into Moss Street to Rank No.126.



LGKZNG27-2018-OCT

REGION: ALL

1) Application Number: APP0104157

3) Applicant: LB MAKHAYE ID NO. 6601055489081

Association: MUSGRAVE TAXI ASSOCIATION (M&M)

5) Existing Licence Holder: NOT APPLICABLE

ID NO. NOT APPLICABLE

2) Gazette Number: LGKZNG27-2018-OCT

4) Applicant Address: P O BOX 1083 HOWICK KWA-ZULU NATAL 3290

Existing Licence Holder Address:

NOT APPLICABLE

7) Type of application: NEW OPERATING LICENCE

9) Vehicle Type: MINIBUS

8) Operating Licence Number: LGKZN1303000898

10) 1 X 9 (SEATED) + 0 (STANDING)

11) Region: DURBAN CENTRAL

12.1 INTER-CITY TO MUSGRAVE (BEREA & MORNINGSIDE):

FROM APPROVED TAXI RANK IN PINE STREET TURN LEFT INTO GARDINER STREET TURN RIGHT INTO SMITH STREET PICK UP ALONG SMITH STREET ALL COMMUTERS INTENDED TO BE CONVEY TO BEREA ROAD AND BEREA CENTRE THEN PROCEED TO (M13) BEREA ROAD PICK UP AND DROP-OFF ALONG BEREA ROAD THEN TURN RIGHT INTO ESSENWOOD ROAD PICK UP AND DROP-OFF AT MUSGRAVE CENTRE, PICK- UP AND DROP -OFF AND PROCEED THEN TURN RIGHT INTO ST THOMAS ROAD PICK-UP AND DROP-OFF THEN TURN LEFT INTO MUSGRAVE ROAD AND PROCEED AND THEN PICK-UP AND DROP-OFF ALONG THE WAY TILL MITCHELL PARK THEN TURN RIGHT INTO FLORIDA ROAD PICK-UP AND DROP-OFF AND PROCEED INTO WINDERMERE ROAD, MITCHELL CIRCLE AND PICK-UP AND DROP-OFF THEN LEFT INTO 1ST AVE THEN LEFT INTO KENT ROAD, PICK-UP AND DROP-OFF AT GAME CITY THEN TURN RIGHT INTO (R102)UMGENI ROAD PICK-UP AND DROP-OFF ALL COMMUTERS INTENDED TO BE CONVEY INTO CITY CENTRE, TEACHERS CENTRE, KWAMASHU-RANK. NEWLANDS EAST TAXI RANK, WENTWORTH TAXI RANK AND THE WORKSHOP, PROCEED INTO SOLDIERS WAY THEN PROCEED INTO GARDINER STREET THEN TURN LEFT INTO WEST STREET DROP-OFF ONLY AND TURN LEFT INTO ALIWAL STREET THEN LEFT INTO PINE STREET WHERE THE STARTING POINT IS SITUATED, RANK 115.

12.2 FROM APPROVED TAXI RANK IN PINE STREET TURN LEFT INTO GARDINER STREET THEN TURN RIGHT INTO SMITH STREET THEN RIGHT INTO FIELD STREET, PICK-UP ALL COMMUTERS INTENDED TO BE CONVEY TO KWAMASHU RANK, TEACHERS CENTRE, DURBAN RAILWAY STATION, GAME CITY AND ALL THE WAY TO MORNINGSIDE AND BEREA AREAS THEN PROCEED INTO ALBERT STREET AND PROCEED INTO (R102) UMGENI ROAD PICK-UP AND DROP- OFF AT DURBAN RAILWAY STATION PICK-UP AND DROP-OFF THEN TURN LEFT INTO KENT ROAD PICK-UP AND DROP-OFF AT THE GAME CITY PROCEED INTO 1ST AVE THEN MITCHELL CIRCLE PROCEED INTO FLORIDA PICK-UP AND DROP-OFF EN ROUTE THEN TURN LEFT INTO MUSGRAVE ROAD PICK-UP AND DROP-OFF ALONG THE ROUTE AND AT MUSGRAVE CENTRE THEN PROCEED AND TURN LEFT INTO (M13)BEREA ROAD NORTH PICK-UP AND DROP-OFF THEN TURN RIGHT INTO BOTANIC GARDENS AND ALONG BEREA ROAD THEN PROCEED INTO WEST STREET AND DROPPING-OFF ONLY TILL TURN LEFT INTO ALIWAL STREET THEN LEFT INTO PINE STREET WHERE THE STARTING POINT IS SITUATED, RANK 115.



LGKZNG27-2018-OCT

REGION: ALL

1) Application Number: APP0104160

Applicant: S ZUMA
 ID NO. 9206305623088

Association: IMPENDLE TAXI ASSOCIATION

5) Existing Licence Holder: FJ ZUMA

ID NO. 5804305699084

7) Type of application: DECEASED TRANSFER

9) Vehicle Type: MINIBUS

11) Region: UMGUNGUNDLOVU

2) Gazette Number: LGKZNG27-2018-OCT

4) Applicant Address: P.O. BOX 1326 HOWICK 3290

6) Existing Licence Holder Address: P O BOX 1326

HOWICK KWA-ZULU NATAL 3290

8) Operating Licence Number: LGKZN0403001441

10) 1 X 14 (SEATED) + 0 (STANDING)

12.1 13. GOMANE TO IMPENDLE.

FORWARD ROUTE.

FROM NHLABAMKHOSI – GOMANE OPERATE ALONG (1351), TILL PROCEED INTO (A1852), THEN CROSS THE RIVER, TURN LEFT INTO (D1224), PROCEED TILL TURN RIGHT INTO (P127), PROCEED STRAIGHT INTO (P130), TURN LEFT INTO MAFAHLENI STREET, TURN ELFT INTO IMPENDLE TAXI RANK TO PICK UP AND DROP OFF.

RETURN ROUTE

FROM IMPENDLE TAXI RANK, URN RIGHT INTO MAFAHLENI STREET, PROCEED STRAIGHT AND CROSS (P130) INTO (D1351) THEN OPERATE AS PER FORWARD ROUTE BACK TO NHLABAMKHOSI – GOMANE.

(NO RESTRICTION ON FORWARD ROUTE).

12.2 FROM NOVUKA LOCATION OPERATE ALONG (P131), TURN RIGHT INTO (P130), PROCEED TILL TURN RIGHT INTO MAFAHLENI STREET, TURN LEFT INTO IMPENDLE TAXI RANK TO PICK UP AND DROP OFF PASSENGERS

FROM IMPENDLE TAXI RANK TURN RIGHT INTO MAFAHLENI STREET, TURN LEFT INTO (P130), THEN OPERATE AS PER FORWARD ROUTE BACK TO NOVUKA LOCATION.

12.3 INZINGA LOCATION, EMZUMBE OPERATE ALONG (A1886), THEN TURN LEFT INTO (A1897), TURN RIGHT INTO (P129) AT THE INTERSECTION OF (A1897, TURN RIGHT INTO (P129), AT THE INTERSECTION OF (A1891) AND (P129), THEN PROCEED, TURN LEFT INTO (A1890), LEADING THE ESKHALENI, PROCEED STRAIGHT INTO (A1887), LEADING TO PANINKUKHU AND KWA-NZAMA STORE, PROCEED TILL TURN RIGHT TO REJOIN (P129), THEN PASS THE FOLLOWING LOCATIONS: EMAROMENI, NXAMALALA TRIBAL COURT, NXAMALALA CLINIC AND LAGAJU SECONDARY SCHOOL, THE PROCEED STRAIGHT ALONG (P129), TILL THE INTERSECTION OF (P129) AND (P127), PRIOR TO CROSS INZINGA BRIDGE, THEN PROCEED STRAIGHT INTO (P127) AND THEN OPERATE AS PER ROUTE (34) TO IMPENDLE TAXI RANK

FROM IMPENDLE TAXI RANK, TURN RIGHT INTO MAFAHLENI STREET, TURN RIGHT INTO (P130), TURN RIGHT INTO (P127), THEN OPERATE AS PER FORWARD ROUTE BACK TO IZINGA LOCATION.



LGKZNG27-2018-OCT

REGION: ALL

| | | | REGION: ALL | | |
|-------|--|---|---|--|--|
| 1) | Application Number: APP0104167 | 2) | Gazette Number: LGKZNG27-2018-OCT | | |
| , | Applicant: NR SHEZI ID NO. 7012265350080 Association: IZINGOLWENI TAXI OWNERS ASSOCIATION | 4) | Applicant Address: PO BOX 163 NQABENI 468O | | |
| | Existing Licence Holder: NOT APPLICABLE ID NO. NOT APPLICABLE | 6) | Existing Licence Holder Address: NOT APPLICABLE | | |
| 7) | Type of application: NEW OPERATING LICENCE | 8) | Operating Licence Number: NOTAVAILABLE | | |
| 9) | Vehicle Type: MINIBUS | | 1 X 14 (SEATED) + 0 (STANDING) | | |
| 11) | Region: UGU-OGWINI | | | | |
| 12.1 | FROM APPROVED TAXI RANK IN IZINGOLWENI, TURN LEFT INTO N2-22, AND TURN LEFT INTO M4. PROCEED ALONG M4 TO DURBAN APPROVED TAXI RANK. OFFLOAD, LOAD AND RETURN ALONG THE FORWARD ROUTE IN REVERSE. | | | | |
| 12.2 | IZINGOLWENI TO EDEN STORE FROM IZINGOLWENI TAXI RANK TAKE P284 TO EDEN STORE APPROVED TAXI RANK. OFFLOAD, LOAD AND RETURN ALONG THE FORWARD ROUTE IN REVERSE. | | | | |
| 12.3 | FROM IZINGOLWENI TAXI RANK TURN LEFT TO N2-22.PROCEED ALONG N2-22 INTO HARDING TAXI RANK.OFFLOAD, LOAD AND RETURN ALONG THE FORWARD ROUTE IN REVERSE. | | | | |
| 12.4 | FROM IZINGOLWENI TAXI RANK TAKE P284 AND TURN LEFT TO P732 AND STRAIGHT TO MARGATE TAXI RANK AND RETURN ALONG THE SAME ROUTE. | | | | |
| 12.5 | FROM IZINGOLWENI TAXI RANK TAKE P284, TURN LEFT TO P57 ROAD AND INTO BIZANA TAXI RANK. OFFLOAD, LOAD AND RETURN ALONG THE FORWARD ROUTE IN REVERSE. | | | | |
| 12.6 | IZINGOLWENI TO ORIBI FLATS FROM IZINGOLWENI TAXI RANK TURN TO N2-22 ORIBI FLATS AND RETURN ALONG THE SAME ROUTE. | | | | |
| 12.7 | IZINGOLWENI TO THONJENI / MAHLABATHINI. | IZINGOLWENI TO THONJENI / MAHLABATHINI. | | | |
| | FROM IZINGOLWENI TAXI RANK, TURN LEFT TO N2- MAHLABATHINI AND RETURN ALONG THE SAME RO | , | JRN RIGHT TO D860 TO THONJENI / | | |
| 12.8 | IZINGOLWENI TO THUNGWA TAXI RANK. | | | | |
| | FROM IZINGOLWENI TAXI RANK TURN LEFT TO N2-2 OFFLOAD, LOAD AND RETURN ALONG THE FORWA | , | | | |
| 12.9 | IZINGOLWENI TO PORT SHEPSTONE TAXI RANK. | | | | |
| | FROM IZINGOLWENI TAXI RANK TAKE P284, THEN T SHEPSTONE TAXI RANK AND RETURN ALONG THE | | | | |
| 12.10 | O IZINGOLWENI TO CHIBINI FROM APPROVED TAXI RANK IN IZINGOLWENI TUR TO CHIBINI TAXI RANK. OFF LOAD, LOAD AND RETU | | | | |
| 12.1 | I IZINGOLWENI TO GCILIMA FROM APPROVED TAXI RANK IN IZINGOLWENI, INTO TAXI RANK BAMBULA TAXI RANK, TURN LEFT TO P7 AND RETURN ALONG THE FORWARD ROUTE IN RE | 732 RC | DAD TO GCILIMA TAXI RANK, OFFLOAD, LOAD | | |



LGKZNG27-2018-OCT

REGION: ALL

1) Application Number: APP0104168

Applicant: MM GWAMANDA
 ID NO. 7812205475081

Association: UMLAZI NORTH TAXI OWNERS

ASSOCIATION

5) Existing Licence Holder: NOT APPLICABLE

ID NO. NOT APPLICABLE

2) Gazette Number: LGKZNG27-2018-OCT

4) Applicant Address: 163 LOTUS DRIVE PARK ISIPINGO KWA-ZULU NATAL 4110

Existing Licence Holder Address:

NOT APPLICABLE

7) Type of application: NEW OPERATING LICENCE 8) Operating Licence Number: NOTAVAILABLE

9) Vehicle Type: MINIBUS 10) 1 X 12 (SEATED) + 0 (STANDING)

11) Region: NINGIZMU 2

12.1 FROM APPROVED TAXI RANK UMLAZI STATION NORTH SIDE ALONG SOKESIMBONE ROAD, TURN LEFT INTO KING DINGANE LEFT INTO SIBUSISO MDAKANE ROAD BECOMING ROAD R1902, PICK AND 'DROP, TURN LEFT INTO PRINCE MCWAYIZENI AND TURN LEFT INTO ISIPINGO OLD MAIN ROAD LEFT TO APPROVED TAXI RANK AT ALEXANDRA ROAD, LEFT INTO CHURCH LANE, TURN RIGHT INTO NWABI ROAD BACK TO ISIPINGO OLD MAIN ROAD AND PROCEED TO UMLAZI TAXI RANK ALONG THE SAME ROUTE IN REVERSE.

12.2 FROM APPROVED TAXI RANK UMLAZI STATION NORTH SIDE SOKESIMBONE TURN LEFT KING DINGANE BORABORA TURN AROUND BACK TO KING DINGANE LEFT SIBUSISO MDAKANE ROAD BECOMING ROAD R1902 PICK 'N DROP TURN LEFT MANGOSUTHU HIGHWAY PICK 'N DROP PRINCE MSHIYENI MEMORIAL HOSPITAL TURN LEFT TO R102 UMBILO ROAD, BEREA ROAD AND PROCEED INTO AND ALONG THE WESTERN FREEWAY (N3) TURN LEFT INTO M13 AND TURN LEFT INTO RICHMOND ROAD, TURN RIGHT INTO ALEXANDRA ROAD, CLARK ROAD RIGHT INTO MOSS ROAD RIGHT INTO ALEXANDRA ROAD TO APPROVED TAXI STOP IN SWANFIELD ROAD, WESTMED, AND RETURN ALONG THE SAME ROUTE TO UMLAZI NORTH TAXI RANK IN REVERSE.

12.3 FROM APPROVED TAXI RANK UMLAZI STATION NORTH SIDE SOKESIMBONE ROAD TURN LEFT KING DINGANE, BORABORA ROAD TURN AROUND BACK INTO KING DINGANE LEFT INTO SIBUSISO MDAKANE ROAD BECOMING ROAD R1902 PICK 'N DROP, TURN LEFT INTO PRINCE MCWAHYENZI AND TURN LEFT INTO ISIPINGO OLD MAIN ROAD, TURN RIGHT INTO RANA ROAD, TURN RIGHT INTO R102 TURN LEFT INTO PROSPECTION INDUSTRIAL AREA, PICK - UP AND SET DOWN AND RETURN TO UMLAZI NORTH TAXI RANK ALONG THE SAME ROUTE IN REVERSE.

FROM APPROVED TAXI RANK UMLAZI STATION NORTH SIDE INTO SOKESIMBONE ROAD LEFT INTO KING DINGANE BORABORA TURN AROUND TO KING DINGANE, LEFT INTO SIBUSISO MDAKANE ROAD R1902 PICK N' DROP LEFT INTO MANGOSUTHU HIGH WAY PICK 'N DROP LEFT INTO PRINCE MSHIYENI MEMORIAL HOSPITAL, BACK TO MANGOSUTHU HIGHWAY, LEFT INTO R102, RIGHT INTO M4, LEFT INTO MOORE ROAD RIGHT INTO WARWICK AVENUE, TURN RIGHT TO WEST STREET DROP PASSENGERS ALONG WEST STREET RIGHT INTO POINT ROAD RIGHT INTO FISHER STREET, RIGHT INTO SHEPSTONE STREET, LEFT INTO PINE STREET, RIGHT INTO FIELD STREET, LEFT INTO QUEEN STREET TAXI RANK AND PROCEED TO QUEEN STREET RANK.

OF

FROM QUEEN STREET, RIGHT INTO RUSSELL STREET, LEFT INTO LEOPOLD STREET, LEFT INTO MARKET ROAD, INTO THE SERVICE ROAD BEHIND THE ENGLISH MARKET, AND PROCEED TO THE TAXI RANK.

RFTURN

FROM QUEEN STREET TAXI RANK, RIGHT INTO RUSSELL STREET, LEFT INTO LEOPOLD STREET, LEFT INTO MARKET ROAD, INTO WILLIAMS ROAD, LEFT INTO MOORE ROAD, INTO INKOSI ALBERT LUTHULI FREEWAY (M4), AND PROCEED TO UMLAZI ALONG THE FORWARD ROUTE IN REVERSE.

FROM WARWICK AVENUE TAXI RANK, LEFT INTO WEST STREET, RIGHT INTO WILLIAMS ROAD, LEFT INTO MOORE ROAD, INTO INKOSI ALBERT LUTHULI FREEWAY (M4), AND PROCEED TO UMLAZI ALONG THE FORWARD ROUTE IN REVERSE NB:NO PICKING UP OF PASSENGERS IN THE CBD ON THE INWARD JOURNEY AND NO DROPPING OFF ON THE OUTWARD JOURNEY.



LGKZNG27-2018-OCT

REGION: ALL

12.5 FROM APPROVED TAXI RANK UMLAZI STATION NORTH SIDE SOKESIMBONE ROAD, LEFT INTO KING DINGANE, BORABORA TURN TO KING DINGANE INTO SIBUSISO MDAKANE ROAD BECOMING ROAD R1902, PICK 'N DROP, JOINING SOUTH COAST ROAD, EDWIN SWALES VC DRIVE, M7 RIGHT INTO SARNIA ROAD PASS ROSSBURGH, RIGHT TURN UMBILO ROAD RIGHT TURN GALE STREET TURN RIGHT INTO DALTON ROAD TO APPROVED TAXI STOP IN DALTON ROAD.

RETURN.

FROM DALTON ROAD, TURN RIGHT INTO WILLIAMS ROAD, INTO SYDNEY ROAD, INTO SARNIA, UMBILO ROAD, INTO EDWIN SWALES VC DRIVE (M7), RIGHT INTO SOUTH COAST ROAD, INTO MANGOSUTHU HIGHWAY (M30), RIGHT INTO ROAD 1902 INTO SIBUSISO MDAKANE AND PROCEED AS PER FORWARD ROUTE IN REVERSE TO UMLAZI TAXI RANK AT UMLAZI STATION NORTH SIDE.



LGKZNG27-2018-OCT

| | SAME | Province of KwaZulu-Natal | | REGION: ALL | | | |
|------|---|--|-----|--|--|--|--|
| 1) | Application N | Number: APP0104171 | 2) | Gazette Number: LGKZNG27-2018-OCT | | | |
| 3) | Applicant: JE ID NO. 68041 Association: SHEPS) | | 4) | Applicant Address: PO BOX 46595 HIBBERDEN KWAZULU-NATAL | | | |
| 5) | Existing Licence Holder: NOT APPLICABLE ID NO. NOT APPLICABLE | | 6) | 4265 Existing Licence Holder Address: NOT APPLICABLE | | | |
| 7) | Type of appli | ication: NEW OPERATING LICENCE | 8) | Operating Licence Number: NOTAVAILABLE | | | |
| 9) | Vehicle Type | : MINIBUS | 10) | 1 X 15 (SEATED) + 0 (STANDING) | | | |
| 11) | Region: UGU | J-OGWINI | | | | | |
| 12.1 | 4. PORT S | SHEPSTONE TO JOHANNESBURG. | | | | | |
| | WINKELS ALONG H | PORT SHEPSTONE TAXI RANK TO RYDER STREET JOINING R102 TO HIBBERDENE TURN WINKELSPRUIT TO UMBUMBULU TO PIETERMARITZBURG TO N3 WEST JOHANNESBURG, INTO AND ALONG HARROW ROAD, ANDERSON STREET TO WANDERERS STREET TAXI RANK JOHANNESBURG AND RETURN. | | | | | |
| 12.2 | UMKOMA BROOK S | PORT SHEPSTONE ALONG RYDER STREET JOINING R102 TO HIBBERDENE LOAD HIBBERDENE, FAFA, UMKOMAAS, AMANZIMTOTI JOINING JOURNEY ROAD TO OFF LOAD ISIPHINGO, REUNION, WEMA TO BROOK STREET 61, AND RETURN TO PORT SHEPSTONE OFFLOAD, UMTHWALUME, HIBBERDENE TO PORT SHEPSTONE TAXI RANK RYDER STREET. | | | | | |
| 12.3 | PORT SH | EPSTONE TO MTATA | | | | | |
| | LOAD MT SHEPSTO | PORT SHEPSTONE TAXI RANK TO MANDELA DRIVE ALONG N2 IZINGOLWENI- HARDING- KOKSTAD OFF LOAD MT AYLIFF, QUMBU, TSOLO, MT FREE TO UMTATA TO MADERIA STREET, AND RETURN TO PORT SHEPSTONE. OFF LOAD PADDOCK, MURCHISON, BOBOYI, MARBURG BATES DIRECT TO PORT SHEPSTONE TAXI RANK. | | | | | |
| 12.4 | 2. PORT S | SHEPSTONE TO UMZINTO | | | | | |
| | ROAD TO | PORT SHEPSTONE TAXI RANK ALONG RYDER STREET JOINING R102 TO HIBBERDEN JOINING SEZELA ROAD TO UMZINTO TAXI RANK RETURN TO PORT SHEPSTONE TAXI RANK OFF LOAD FAFA, HIBBERDENE DIRECT TO PORT SHEPSTONE TAXI RANK. | | | | | |



LGKZNG27-2018-OCT

REGION: ALL

1) Application Number: APP0104175

3) Applicant: LUTCHMEE GOVENDER

ID NO. 4610030110086

Association: CHATSWORTH MINIBUS ASSOCIATION

2) Gazette Number: LGKZNG27-2018-OCT

4) Applicant Address:
23 ARBENTON CRESCENT
ARENA PARK
CHATSWORTH
KWA-ZULU NATAL

4092

5) Existing Licence Holder: NOT APPLICABLE

ID NO. NOT APPLICABLE

6) Existing Licence Holder Address:

NOT APPLICABLE

7) Type of application: NEW OPERATING LICENCE

8) Operating Licence Number: LKNKZN0111382

9) Vehicle Type: MINIBUS TAXI

10) 1 X 9-16 (SEATED) + 0 (STANDING)

11) Region: NINGIZMU 2

12.1 APPROVED ROUTES

CHATSWORTH MINIBUS ASSOCIATION

1. FROM PRIVATE RANKING FACILITIES: CHECKERS CENTRE IN JOYHURST STREET TO SHALLCROSS RIDGE CENTRE in Link Road, turn right into Joyhurst Street, turn right into Chatsworth Circle, left into Croftdene Drive, right into Montdene Drive, left into Road 702, left into Road 701, right into Road 751, right into Moorton Drive, left into Arena Park Drive, direct to Moorcross Drive, right into Crossmoor Drive, left into Moorcross Drive, right into Klaarwater Road, right into Link Road, up until Shallcross Ridge Centre and return along the same route to Checkers Centre in Joyhurst Street.

- 12.2 2. FROM PRIVATE RANKING FACILITIES: CHECKERS CENTRE IN JOYHURST STREET TO LOTUS GARAGE IN CHATSWORTH MAIN ROAD, right Bhaktivedanta Swami Circle, right into Main Street, direct into Florence Nightingale Drive, left into Sunset Avenue, left into Erica Avenue, right into Syringa Avenue, left into Woohurst Drive, right into Collier Avenue, left into Chatsworth Main Road, and proceed to Lotus Garage and return along the forward route in reverse to Checkers Centre in Joyhurst Street.
- 12.3 3. FROM PRIVATE RANKING FACILITIES: CHECKERS CENTRE IN JOYHURST STREET TO SILVER GLEN SHOPPING MALL, right into Joyhurst Street, right into Chatsworth Circle, left into Croftdene Drive, right into Silverglen Drive, direct into Bull-Bull Drive, left into Havenside Drive, left into Summerfield Road, left into Pelican Drive, left into Silverglen Drive, and proceed into Silverglen Shopping Mall and return along the forward route in reverse to Checkers in Joyhurst Street.
- 12.4 4. FROM CHECKERS CENTRE IN JOYHURST STREET IN CHATSWORTH, TO DURBAN:

From Checkers Centre in Joyhurst Street, Chatsworth, right into Main Street, left into Chatsdene Street, right into Florence Nightingale Drive, left into Higginson Highway, right into Crossmoor Drive, left into Moorcross Drive, left into Road 1124 up until the corner with Klaarwater Drive, and return along Road 1124, left into Moorcross Drive, into Arena Park Drive, right into Moorton Drive, left into Road 751, left into Road 701, right into 702, right into Road 502, left into Road 501, right into Arena Park Drive, left into Chatsworth Circle, right into Main Street, into Road 301, right into Woodhurst Drive, into Collier Avenue, right into Chatsworth Main Road, into Pelican Drive, left into Havenside Drive, right into Impala Drive, right into Higginson Highway, into Grimbys Road, left into South Coast Road, right into Southern Freeway, left into Moore Road, right into Warwick Avenue, right into Alice Street, right into Soldiers Way, right into Pine Street Rank No. 84 or alternatively into Albert Street, then left into Prince Edward Street into Rank 116 and return along Prince Alfred, into Smith Street, into Southern Freeway and return along the forward route in reverse.



LGKZNG27-2018-OCT

REGION: ALL

12.5 5. FROM CHECKERS CENTRE IN JOYHURST STREET IN CHATSWORTH, TO DURBAN:

From Checkers Centre in Joyhurst Street, Chatsworth, right into Main Street, left into Chatsdene Street, right into Florence Nightingale Drive, left into Higginson Highway, right into Crossmoor Drive, left into Moorcross Drive, left into Road 1124 up until the corner with Klaarwater Drive, and return along Road 1124, left into Moorcross Drive, into Arena Park Drive, right into Moorton Drive, left into Road 751, left into Road 701, right into 702, right into Road 502, left into Road 501, right into Arena Park Drive, left into Chatsworth Circle, right into Main Street, into Road 301, right into Woodhurst Drive, into Collier Avenue, right into Chatsworth Main Road, into Pelican Drive, left into Havenside Drive, right into Impala Drive, right into Higginson Highway, into Grimbys Road, left into South Coast Road, right into Southern Freeway, left into Moore Road, right into Warwick Avenue, right into Alice Street, right into Soldiers Way, right into Pine Street Rank No. 84 or alternatively into Albert Street, then left into Prince Edward Street into Rank 116 and return along Prince Alfred, into Smith Street, into Southern Freeway and return along the forward route in reverse.

12.6 RESTRICTIONS

 Route 5 is limited 300 vehicles per day to be identified by the Taxi Association by means of an operational schedule which must be submitted to the Board and the Metro Police on a monthly basis or when a change occurs.



LGKZNG27-2018-OCT

REGION: ALL

1) Application Number: APP0104176

 Applicant: SA EBRAHIM ID NO. 7204305184088

Association: CHATSWORTH MINIBUS ASSOCIATION

2) Gazette Number: LGKZNG27-2018-OCT

4) Applicant Address:
22 ZINTEX STREET
HAVENSIDE, CHATSWORTH
KWA ZULU NATAL
KWA-ZULU NATAL

4092

5) Existing Licence Holder: NOT APPLICABLE

ID NO. NOT APPLICABLE

6) Existing Licence Holder Address:

NOT APPLICABLE

7) Type of application: NEW OPERATING LICENCE

8) Operating Licence Number: LKNKZN0111377

1 X 13 (SEATED) + 0 (STANDING)

9) Vehicle Type: MINIBUS

11) Region: NINGIZMU 2

12.1

APPROVED ROUTES

CHATSWORTH MINIBUS ASSOCIATION

1. FROM PRIVATE RANKING FACILITIES: CHECKERS CENTRE IN JOYHURST STREET TO SHALLCROSS RIDGE CENTRE in Link Road, turn right into Joyhurst Street, turn right into Chatsworth Circle, left into Croftdene Drive, right into Montdene Drive, left into Road 702, left into Road 701, right into Road 751, right into Moorton Drive, left into Arena Park Drive, direct to Moorcross Drive, right into Crossmoor Drive, left into Moorcross Drive, right into Klaarwater Road, right into Link Road, up until Shallcross Ridge Centre and return along the same route to Checkers Centre in Joyhurst Street.

- 12.2 2. FROM PRIVATE RANKING FACILITIES: CHECKERS CENTRE IN JOYHURST STREET TO LOTUS GARAGE IN CHATSWORTH MAIN ROAD, right Bhaktivedanta Swami Circle, right into Main Street, direct into Florence Nightingale Drive, left into Sunset Avenue, left into Erica Avenue, right into Syringa Avenue, left into Woohurst Drive, right into Collier Avenue, left into Chatsworth Main Road, and proceed to Lotus Garage and return along the forward route in reverse to Checkers Centre in Joyhurst Street.
- 12.3 3. FROM PRIVATE RANKING FACILITIES: CHECKERS CENTRE IN JOYHURST STREET TO SILVER GLEN SHOPPING MALL, right into Joyhurst Street, right into Chatsworth Circle, left into Croftdene Drive, right into Silverglen Drive, direct into Bull-Bull Drive, left into Havenside Drive, left into Summerfield Road, left into Pelican Drive, left into Silverglen Drive, and proceed into Silverglen Shopping Mall and return along the forward route in reverse to Checkers in Joyhurst Street.
- 12.4 4. FROM CHECKERS CENTRE IN JOYHURST STREET IN CHATSWORTH, TO DURBAN:

From Checkers Centre in Joyhurst Street, Chatsworth, right into Main Street, left into Chatsdene Street, right into Florence Nightingale Drive, left into Higginson Highway, right into Crossmoor Drive, left into Moorcross Drive, left into Road 1124 up until the corner with Klaarwater Drive, and return along Road 1124, left into Moorcross Drive, into Arena Park Drive, right into Moorton Drive, left into Road 751, left into Road 701, right into 702, right into Road 502, left into Road 501, right into Arena Park Drive, left into Chatsworth Circle, right into Main Street, into Road 301, right into Woodhurst Drive, into Collier Avenue, right into Chatsworth Main Road, into Pelican Drive, left into Havenside Drive, right into Impala Drive, right into Higginson Highway, into Grimbys Road, left into South Coast Road, right into Southern Freeway, left into Moore Road, right into Warwick Avenue, right into Alice Street, right into Soldiers Way, right into Pine Street Rank No. 84 or alternatively into Albert Street, then left into Prince Edward Street into Rank 116 and return along Prince Alfred, into Smith Street, into Southern Freeway and return along the forward route in reverse.



LGKZNG27-2018-OCT

REGION: ALL

12.5 5. FROM CHECKERS CENTRE IN JOYHURST STREET IN CHATSWORTH, TO DURBAN:

From Checkers Centre in Joyhurst Street, Chatsworth, right into Main Street, left into Chatsdene Street, right into Florence Nightingale Drive, left into Higginson Highway, right into Crossmoor Drive, left into Moorcross Drive, left into Road 1124 up until the corner with Klaarwater Drive, and return along Road 1124, left into Moorcross Drive, into Arena Park Drive, right into Moorton Drive, left into Road 751, left into Road 701, right into 702, right into Road 502, left into Road 501, right into Arena Park Drive, left into Chatsworth Circle, right into Main Street, into Road 301, right into Woodhurst Drive, into Collier Avenue, right into Chatsworth Main Road, into Pelican Drive, left into Havenside Drive, right into Impala Drive, right into Higginson Highway, into Grimbys Road, left into South Coast Road, right into Southern Freeway, left into Moore Road, right into Warwick Avenue, right into Alice Street, right into Soldiers Way, right into Pine Street Rank No. 84 or alternatively into Albert Street, then left into Prince Edward Street into Rank 116 and return along Prince Alfred, into Smith Street, into Southern Freeway and return along the forward route in reverse.

12.6 RESTRICTIONS

 Route 5 is limited 300 vehicles per day to be identified by the Taxi Association by means of an operational schedule which must be submitted to the Board and the Metro Police on a monthly basis or when a change occurs.



LGKZNG27-2018-OCT

| | Province of KwaZulu-Natal | | REGION: ALL | | | |
|------|---|-----|--|--|--|--|
| 1) | Application Number: APP0104177 | 2) | Gazette Number: LGKZNG27-2018-OCT | | | |
| 3) | Applicant: PJ SIBIYA ID NO. 7404095440084 Association: TUGELA FERRY TAXI ASSOCIATION | 4) | Applicant Address: PO BOX 58 TUGELA FERRY KWAZULU-NATAL | | | |
| | | | 3010 | | | |
| 5) | Existing Licence Holder: NOT APPLICABLE ID NO. NOT APPLICABLE | 6) | Existing Licence Holder Address: NOT APPLICABLE | | | |
| 7) | Type of application: NEW OPERATING LICENCE | 8) | Operating Licence Number: LKNKZN0146674 | | | |
| 9) | Vehicle Type: MINIBUS | 10) | 1 X 13 (SEATED) + 0 (STANDING) | | | |
| 11) | Region: UMZINYATHI | | | | | |
| 12.1 | TUGELA FERRY TO PIETERMARITZBURG FROM APPROVED TAXI RANK IN TUGELA FERRY INTO R33 PASS GREYTOWN, PASS NEW HANOVER INTO OLD GREYTOWN ROAD INTO PIETERMARITZBURG TAXI RANK, RETURN ALONG FORWARD ROUTE IN REVERSE. | | | | | |
| 12.2 | TUGELA FERRY TO GREYTOWN FROM APPROVED TAXI RANK IN TUGELA FERRY INTO R33 ROADS, PASS KEATES DRIFT - INTO GREYTOWN TAXI RANK RETURN ALONG THE SAME ROUTE. | | | | | |
| 12.3 | TUGELA FERRY TO DURBAN FROM APPROVED TAXI RANK IN TUGELA FERRY INTO R33 PASS GREYTOWN PASS NEW HANOVER INTO OLD GREYTOWN ROAD INTO N3 DROP OFF PASSENGERS ONLY AT PINETOWN M13, BACK INTO N3 INTO ALICE STREET DROP AND LOAD PASSENGERS, RETURN ALONG THE FORWARD ROUTE IN RESERVE. | | | | | |
| 12.4 | 4 TUGELA FERRY TO JOHANNESBURG: | | | | | |

FROM APPROVED RANK IN TUGELA FERRY PASS POMEROY, DUNDEE PASS NEW CASTLE PASS VOLKSRUST, STANDERTON PASS BALFOUR INTO HEIDELBURG INTO N3 PROCEED TO JOHANNESBURG

TAXI RANK OFFLOAD, LOAD AND RETURN ALONG THE FORWARD ROUTE IN RESERVE.



LGKZNG27-2018-OCT

REGION: ALL

1) Application Number: APP0104178

Applicant: L GOVENDER ID NO. 4610030110086

3)

Association: CHATSWORTH MINIBUS ASSOCIATION

2) Gazette Number: LGKZNG27-2018-OCT

4) Applicant Address:
23 ARBENTON CRESCENT
ARENA PARK
CHATSWORTH
KWA-ZULU NATAL

4092

5) Existing Licence Holder: NOT APPLICABLE

ID NO. NOT APPLICABLE

6) Existing Licence Holder Address:

NOT APPLICABLE

7) Type of application: NEW OPERATING LICENCE

8) Operating Licence Number: LKNKZN019549

9) Vehicle Type: MINIBUS TAXI

10) 1 X 9-16 (SEATED) + 0 (STANDING)

11) Region: NINGIZMU 2

- 12.1 2. FROM PRIVATE RANKING FACILITIES: CHECKERS CENTRE IN JOYHURST STREET TO LOTUS GARAGE IN CHATSWORTH MAIN ROAD, right Bhaktivedanta Swami Circle, right into Main Street, direct into Florence Nightingale Drive, left into Sunset Avenue, left into Erica Avenue, right into Syringa Avenue, left into Woohurst Drive, right into Collier Avenue, left into Chatsworth Main Road, and proceed to Lotus Garage and return along the forward route in reverse to Checkers Centre in Joyhurst Street.
- 12.2 3. FROM PRIVATE RANKING FACILITIES: CHECKERS CENTRE IN JOYHURST STREET TO SILVER GLEN SHOPPING MALL, right into Joyhurst Street, right into Chatsworth Circle, left into Croftdene Drive, right into Silverglen Drive, direct into Bull-Bull Drive, left into Havenside Drive, left into Summerfield Road, left into Pelican Drive, left into Silverglen Drive, and proceed into Silverglen Shopping Mall and return along the forward route in reverse to Checkers in Joyhurst Street.
- 12.3 4. FROM CHECKERS CENTRE IN JOYHURST STREET IN CHATSWORTH, TO DURBAN:

From Checkers Centre in Joyhurst Street, Chatsworth, right into Main Street, left into Chatsdene Street, right into Florence Nightingale Drive, left into Higginson Highway, right into Crossmoor Drive, left into Moorcross Drive, left into Road 1124 up until the corner with Klaarwater Drive, and return along Road 1124, left into Moorcross Drive, into Arena Park Drive, right into Moorton Drive, left into Road 751, left into Road 701, right into 702, right into Road 502, left into Road 501, right into Arena Park Drive, left into Chatsworth Circle, right into Main Street, into Road 301, right into Woodhurst Drive, into Collier Avenue, right into Chatsworth Main Road, into Pelican Drive, left into Havenside Drive, right into Impala Drive, right into Higginson Highway, into Grimbys Road, left into South Coast Road, right into Southern Freeway, left into Moore Road, right into Warwick Avenue, right into Alice Street, right into Soldiers Way, right into Pine Street Rank No. 84 or alternatively into Albert Street, then left into Prince Edward Street into Rank 116 and return along Prince Alfred, into Smith Street, into Southern Freeway and return along the forward route in reverse.

12.4 5. FROM CHECKERS CENTRE IN JOYHURST STREET IN CHATSWORTH, TO DURBAN:

From Checkers Centre in Joyhurst Street, Chatsworth, right into Main Street, left into Chatsdene Street, right into Florence Nightingale Drive, left into Higginson Highway, right into Crossmoor Drive, left into Moorcross Drive, left into Road 1124 up until the corner with Klaarwater Drive, and return along Road 1124, left into Moorcross Drive, into Arena Park Drive, right into Moorton Drive, left into Road 751, left into Road 701, right into 702, right into Road 502, left into Road 501, right into Arena Park Drive, left into Chatsworth Circle, right into Main Street, into Road 301, right into Woodhurst Drive, into Collier Avenue, right into Chatsworth Main Road, into Pelican Drive, left into Havenside Drive, right into Impala Drive, right into Higginson Highway, into Grimbys Road, left into South Coast Road, right into Southern Freeway, left into Moore Road, right into Warwick Avenue, right into Alice Street, right into Soldiers Way, right into Pine Street Rank No. 84 or alternatively into Albert Street, then left into Prince Edward Street into Rank 116 and return along Prince Alfred, into Smith Street, into Southern Freeway and return along the forward route in reverse.



GAZETTE LGKZNG27-2018-

OCT REGION: ALL

12.5 RESTRICTIONS

1. Route 5 is limited 300 vehicles per day to be identified by the Taxi Association by means of an operational schedule which must be submitted to the Board and the Metro Police on a monthly basis or when a change locaus



LGKZNG27-2018-OCT

REGION: ALL

Application Number: APP0104180 Applicant: KM GOVENDER

ID NO. 8105085040086

3)

Association: CHATSWORTH MINIBUS ASSOCIATION

2) Gazette Number: LGKZNG27-2018-OCT

4) **Applicant Address:** 23 ARBENHOME CRESCENT ARENA PARK, CHATSWORTH DURBAN, KWA ZULU NATAL KWA-ZULU NATAL

4092

Existing Licence Holder: NOT APPLICABLE 5)

ID NO. NOT APPLICABLE

6) **Existing Licence Holder Address:**

NOT APPLICABLE

Type of application: NEW OPERATING LICENCE Operating Licence Number: LKNKZN0130137 7) 8)

Vehicle Type: MINIBUS 1 X 15 (SEATED) + 0 (STANDING)

11) Region: NINGIZMU 2

12.1 APPROVED ROUTES

CHATSWORTH MINIBUS ASSOCIATION

1. FROM PRIVATE RANKING FACILITIES: CHECKERS CENTRE IN JOYHURST STREET TO SHALLCROSS RIDGE CENTRE in Link Road, turn right into Joyhurst Street, turn right into Chatsworth Circle, left into Croftdene Drive, right into Montdene Drive, left into Road 702, left into Road 701, right into Road 751, right into Moorton Drive, left into Arena Park Drive, direct to Moorcross Drive, right into Crossmoor Drive, left into Moorcross Drive, right into Klaarwater Road, right into Link Road, up until Shallcross Ridge Centre and return along the same route to Checkers Centre in Joyhurst Street.

- 12.2 2. FROM PRIVATE RANKING FACILITIES: CHECKERS CENTRE IN JOYHURST STREET TO LOTUS GARAGE IN CHATSWORTH MAIN ROAD, right Bhaktivedanta Swami Circle, right into Main Street, direct into Florence Nightingale Drive, left into Sunset Avenue, left into Erica Avenue, right into Syringa Avenue, left into Woohurst Drive, right into Collier Avenue, left into Chatsworth Main Road, and proceed to Lotus Garage and return along the forward route in reverse to Checkers Centre in Joyhurst Street.
- 12.3 3. FROM PRIVATE RANKING FACILITIES: CHECKERS CENTRE IN JOYHURST STREET TO SILVER GLEN SHOPPING MALL, right into Joyhurst Street, right into Chatsworth Circle, left into Croftdene Drive, right into Silverglen Drive, direct into Bull-Bull Drive, left into Havenside Drive, left into Summerfield Road, left into Pelican Drive, left into Silverglen Drive, and proceed into Silverglen Shopping Mall and return along the forward route in reverse to Checkers in Joyhurst Street.
- 12.4 4. FROM CHECKERS CENTRE IN JOYHURST STREET IN CHATSWORTH, TO DURBAN:

From Checkers Centre in Joyhurst Street, Chatsworth, right into Main Street, left into Chatsdene Street, right into Florence Nightingale Drive, left into Higginson Highway, right into Crossmoor Drive, left into Moorcross Drive, left into Road 1124 up until the corner with Klaarwater Drive, and return along Road 1124, left into Moorcross Drive, into Arena Park Drive, right into Moorton Drive, left into Road 751, left into Road 701, right into 702, right into Road 502, left into Road 501, right into Arena Park Drive, left into Chatsworth Circle, right into Main Street, into Road 301, right into Woodhurst Drive, into Collier Avenue, right into Chatsworth Main Road, into Pelican Drive, left into Havenside Drive, right into Impala Drive, right into Higginson Highway, into Grimbys Road, left into South Coast Road, right into Southern Freeway, left into Moore Road, right into Warwick Avenue, right into Alice Street, right into Soldiers Way, right into Pine Street Rank No. 84 or alternatively into Albert Street, then left into Prince Edward Street into Rank 116 and return along Prince Alfred, into Smith Street, into Southern Freeway and return along the forward route in reverse.



GAZETTE LGKZNG27-2018-

REGION: ALL

12.5 5. FROM CHECKERS CENTRE IN JOYHURST STREET IN CHATSWORTH, TO DURBAN:

From Checkers Centre in Joyhurst Street, Chatsworth, right into Main Street, left into Chatsdene Street, right into Florence Nightingale Drive, left into Higginson Highway, right into Crossmoor Drive, left into Moorcross Drive, left into Road 1124 up until the corner with Klaarwater Drive, and return along Road 1124, left into Moorcross Drive, into Arena Park Drive, right into Moorton Drive, left into Road 751, left into Road 701, right into 702, right into Road 502, left into Road 501, right into Arena Park Drive, left into Chatsworth Circle, right into Main Street, into Road 301, right into Woodhurst Drive, into Collier Avenue, right into Chatsworth Main Road, into Pelican Drive, left into Havenside Drive, right into Impala Drive, right into Higginson Highway, into Grimbys Road, left into South Coast Road, right into Southern Freeway, left into Moore Road, right into Warwick Avenue, right into Alice Street, right into Soldiers Way, right into Pine Street Rank No. 84 or alternatively into Albert Street, then left into Prince Edward Street into Rank 116 and return along Prince Alfred, into Smith Street, into Southern Freeway and return along the forward route in reverse.

12.6 RESTRICTIONS

- 1. Route 5 is limited 300 vehicles per day to be identified by the Taxi Association by means of an operational schedule which must be submitted to the Board and the Metro Police on a monthly basis or when a change occurs.
- 12.7 6. FROM RANK NO 80 AT R. K. KHANS HOSPITAL IN CHATSWORTH CIRCLE TO MOBENI HEIGHTS SHOPPING CENTRE IN IMPALA DRIVE, right into Chatsworth Circle, right into Florence Nightingale Drive, right into Westcliff Drive, direct into Pelican Drive, right into Havenside Drive, right into Impala Drive, into Mobeni Heights Shopping Centre and return along the forward route in reverse to R. K. Khan Hospital in Chatsworth Circle.
- 12.8 7. FROM RANK NO. 80 AT R. K. KHANS HOSPITAL IN CHATSWORTH CIRCLE TO CHATSWORTH RIDGE CENTRE IN LINK ROAD, left into Chatsworth Circle, left into Croftdene Drive, right into Montdene Drive, left into Road 702, left into Road 701, right into Road 751, right into Moorton Drive, left into Arena Park Drive, direct into Moorcross Drive, right into Crossmoor Drive, left into Moorcross Drive, right into Klaarwater Road, right into Link Road, proceed to Chatsworth Ridge Centre and return along the forward route in reverse to R. K. Khans Hospital in Chatsworth Circle
- 12.9 8. FROM RANK NO. 113 AT MONTFORD SHOPPING COMPLEX TO SEVEN TANKS, left into Road 701, right into Road 702, right into Road 704, right into Nature Reserve Road, proceed to Seven Tanks and return along the forward route in reverse to Rank No. 113 at Montford Shopping Complex.

2)



GAZETTE

LGKZNG27-2018-OCT

REGION: ALL

Application Number: APP0104181

Applicant: KM GOVENDER 3) ID NO. 8105085040086

Association: CHATSWORTH MINIBUS ASSOCIATION

4) **Applicant Address:**

23 ARBENHOME CRESCENT ARENA PARK, CHATSWORTH DURBAN, KWA ZULU NATAL

Gazette Number: LGKZNG27-2018-OCT

KWA-ZULU NATAL 4092

Existing Licence Holder: NOT APPLICABLE 5)

ID NO. NOT APPLICABLE

6) **Existing Licence Holder Address:**

NOT APPLICABLE

Type of application: NEW OPERATING LICENCE Operating Licence Number: LKNKZN0111427 7) 8)

Vehicle Type: MINIBUS 1 X 15 (SEATED) + 0 (STANDING)

11) Region: NINGIZMU 2

12.1 APPROVED ROUTES

CHATSWORTH MINIBUS ASSOCIATION

1. FROM PRIVATE RANKING FACILITIES: CHECKERS CENTRE IN JOYHURST STREET TO SHALLCROSS RIDGE CENTRE in Link Road, turn right into Joyhurst Street, turn right into Chatsworth Circle, left into Croftdene Drive, right into Montdene Drive, left into Road 702, left into Road 701, right into Road 751, right into Moorton Drive, left into Arena Park Drive, direct to Moorcross Drive, right into Crossmoor Drive, left into Moorcross Drive, right into Klaarwater Road, right into Link Road, up until Shallcross Ridge Centre and return along the same route to Checkers Centre in Joyhurst Street.

- 12.2 2. FROM PRIVATE RANKING FACILITIES: CHECKERS CENTRE IN JOYHURST STREET TO LOTUS GARAGE IN CHATSWORTH MAIN ROAD, right Bhaktivedanta Swami Circle, right into Main Street, direct into Florence Nightingale Drive, left into Sunset Avenue, left into Erica Avenue, right into Syringa Avenue, left into Woohurst Drive, right into Collier Avenue, left into Chatsworth Main Road, and proceed to Lotus Garage and return along the forward route in reverse to Checkers Centre in Joyhurst Street.
- 12.3 3. FROM PRIVATE RANKING FACILITIES: CHECKERS CENTRE IN JOYHURST STREET TO SILVER GLEN SHOPPING MALL, right into Joyhurst Street, right into Chatsworth Circle, left into Croftdene Drive, right into Silverglen Drive, direct into Bull-Bull Drive, left into Havenside Drive, left into Summerfield Road, left into Pelican Drive, left into Silverglen Drive, and proceed into Silverglen Shopping Mall and return along the forward route in reverse to Checkers in Joyhurst Street.
- 12.4 4. FROM CHECKERS CENTRE IN JOYHURST STREET IN CHATSWORTH, TO DURBAN:

From Checkers Centre in Joyhurst Street, Chatsworth, right into Main Street, left into Chatsdene Street, right into Florence Nightingale Drive, left into Higginson Highway, right into Crossmoor Drive, left into Moorcross Drive, left into Road 1124 up until the corner with Klaarwater Drive, and return along Road 1124, left into Moorcross Drive, into Arena Park Drive, right into Moorton Drive, left into Road 751, left into Road 701, right into 702, right into Road 502, left into Road 501, right into Arena Park Drive, left into Chatsworth Circle, right into Main Street, into Road 301, right into Woodhurst Drive, into Collier Avenue, right into Chatsworth Main Road, into Pelican Drive, left into Havenside Drive, right into Impala Drive, right into Higginson Highway, into Grimbys Road, left into South Coast Road, right into Southern Freeway, left into Moore Road, right into Warwick Avenue, right into Alice Street, right into Soldiers Way, right into Pine Street Rank No. 84 or alternatively into Albert Street, then left into Prince Edward Street into Rank 116 and return along Prince Alfred, into Smith Street, into Southern Freeway and return along the forward route in reverse.



LGKZNG27-2018-

REGION: ALL

12.5 5. FROM CHECKERS CENTRE IN JOYHURST STREET IN CHATSWORTH, TO DURBAN:

From Checkers Centre in Joyhurst Street, Chatsworth, right into Main Street, left into Chatsdene Street, right into Florence Nightingale Drive, left into Higginson Highway, right into Crossmoor Drive, left into Moorcross Drive, left into Road 1124 up until the corner with Klaarwater Drive, and return along Road 1124, left into Moorcross Drive, into Arena Park Drive, right into Moorton Drive, left into Road 751, left into Road 701, right into 702, right into Road 502, left into Road 501, right into Arena Park Drive, left into Chatsworth Circle, right into Main Street, into Road 301, right into Woodhurst Drive, into Collier Avenue, right into Chatsworth Main Road, into Pelican Drive, left into Havenside Drive, right into Impala Drive, right into Higginson Highway, into Grimbys Road, left into South Coast Road, right into Southern Freeway, left into Moore Road, right into Warwick Avenue, right into Alice Street, right into Soldiers Way, right into Pine Street Rank No. 84 or alternatively into Albert Street, then left into Prince Edward Street into Rank 116 and return along Prince Alfred, into Smith Street, into Southern Freeway and return along the forward route in reverse.

12.6 RESTRICTIONS

1. Route 5 is limited 300 vehicles per day to be identified by the Taxi Association by means of an operational schedule which must be submitted to the Board and the Metro Police on a monthly basis or when a change occurs.

2)



GAZETTE

LGKZNG27-2018-OCT

REGION: ALL

Application Number: APP0104184

Applicant: KM GOVENDER 3) ID NO. 8105085040086

Association: CHATSWORTH MINIBUS ASSOCIATION

Existing Licence Holder: NOT APPLICABLE 5)

ID NO. NOT APPLICABLE

4)

Gazette Number: LGKZNG27-2018-OCT

Applicant Address: 23 ARBENHOME CRESCENT ARENA PARK, CHATSWORTH DURBAN, KWA ZULU NATAL KWA-ZULU NATAL 4092

6) **Existing Licence Holder Address:**

NOT APPLICABLE

Type of application: NEW OPERATING LICENCE Operating Licence Number: LKNKZN0130138 7) 8)

Vehicle Type: MINIBUS 1 X 15 (SEATED) + 0 (STANDING)

11) Region: NINGIZMU 2

12.1 APPROVED ROUTES

CHATSWORTH MINIBUS ASSOCIATION

1. FROM PRIVATE RANKING FACILITIES: CHECKERS CENTRE IN JOYHURST STREET TO SHALLCROSS RIDGE CENTRE in Link Road, turn right into Joyhurst Street, turn right into Chatsworth Circle, left into Croftdene Drive, right into Montdene Drive, left into Road 702, left into Road 701, right into Road 751, right into Moorton Drive, left into Arena Park Drive, direct to Moorcross Drive, right into Crossmoor Drive, left into Moorcross Drive, right into Klaarwater Road, right into Link Road, up until Shallcross Ridge Centre and return along the same route to Checkers Centre in Joyhurst Street.

- 12.2 2. FROM PRIVATE RANKING FACILITIES: CHECKERS CENTRE IN JOYHURST STREET TO LOTUS GARAGE IN CHATSWORTH MAIN ROAD, right Bhaktivedanta Swami Circle, right into Main Street, direct into Florence Nightingale Drive, left into Sunset Avenue, left into Erica Avenue, right into Syringa Avenue, left into Woohurst Drive, right into Collier Avenue, left into Chatsworth Main Road, and proceed to Lotus Garage and return along the forward route in reverse to Checkers Centre in Joyhurst Street.
- 12.3 3. FROM PRIVATE RANKING FACILITIES: CHECKERS CENTRE IN JOYHURST STREET TO SILVER GLEN SHOPPING MALL, right into Joyhurst Street, right into Chatsworth Circle, left into Croftdene Drive, right into Silverglen Drive, direct into Bull-Bull Drive, left into Havenside Drive, left into Summerfield Road, left into Pelican Drive, left into Silverglen Drive, and proceed into Silverglen Shopping Mall and return along the forward route in reverse to Checkers in Joyhurst Street.
- 12.4 4. FROM CHECKERS CENTRE IN JOYHURST STREET IN CHATSWORTH, TO DURBAN:

From Checkers Centre in Joyhurst Street, Chatsworth, right into Main Street, left into Chatsdene Street, right into Florence Nightingale Drive, left into Higginson Highway, right into Crossmoor Drive, left into Moorcross Drive, left into Road 1124 up until the corner with Klaarwater Drive, and return along Road 1124, left into Moorcross Drive, into Arena Park Drive, right into Moorton Drive, left into Road 751, left into Road 701, right into 702, right into Road 502, left into Road 501, right into Arena Park Drive, left into Chatsworth Circle, right into Main Street, into Road 301, right into Woodhurst Drive, into Collier Avenue, right into Chatsworth Main Road, into Pelican Drive, left into Havenside Drive, right into Impala Drive, right into Higginson Highway, into Grimbys Road, left into South Coast Road, right into Southern Freeway, left into Moore Road, right into Warwick Avenue, right into Alice Street, right into Soldiers Way, right into Pine Street Rank No. 84 or alternatively into Albert Street, then left into Prince Edward Street into Rank 116 and return along Prince Alfred, into Smith Street, into Southern Freeway and return along the forward route in reverse.



GAZETTE LGKZNG27-2018-

REGION: ALL

12.5 5. FROM CHECKERS CENTRE IN JOYHURST STREET IN CHATSWORTH, TO DURBAN:

From Checkers Centre in Joyhurst Street, Chatsworth, right into Main Street, left into Chatsdene Street, right into Florence Nightingale Drive, left into Higginson Highway, right into Crossmoor Drive, left into Moorcross Drive, left into Road 1124 up until the corner with Klaarwater Drive, and return along Road 1124, left into Moorcross Drive, into Arena Park Drive, right into Moorton Drive, left into Road 751, left into Road 701, right into 702, right into Road 502, left into Road 501, right into Arena Park Drive, left into Chatsworth Circle, right into Main Street, into Road 301, right into Woodhurst Drive, into Collier Avenue, right into Chatsworth Main Road, into Pelican Drive, left into Havenside Drive, right into Impala Drive, right into Higginson Highway, into Grimbys Road, left into South Coast Road, right into Southern Freeway, left into Moore Road, right into Warwick Avenue, right into Alice Street, right into Soldiers Way, right into Pine Street Rank No. 84 or alternatively into Albert Street, then left into Prince Edward Street into Rank 116 and return along Prince Alfred, into Smith Street, into Southern Freeway and return along the forward route in reverse.

12.6 RESTRICTIONS

- 1. Route 5 is limited 300 vehicles per day to be identified by the Taxi Association by means of an operational schedule which must be submitted to the Board and the Metro Police on a monthly basis or when a change occurs.
- 12.7 6. FROM RANK NO 80 AT R. K. KHANS HOSPITAL IN CHATSWORTH CIRCLE TO MOBENI HEIGHTS SHOPPING CENTRE IN IMPALA DRIVE, right into Chatsworth Circle, right into Florence Nightingale Drive, right into Westcliff Drive, direct into Pelican Drive, right into Havenside Drive, right into Impala Drive, into Mobeni Heights Shopping Centre and return along the forward route in reverse to R. K. Khan Hospital in Chatsworth Circle.
- 12.8 7. FROM RANK NO. 80 AT R. K. KHANS HOSPITAL IN CHATSWORTH CIRCLE TO CHATSWORTH RIDGE CENTRE IN LINK ROAD, left into Chatsworth Circle, left into Croftdene Drive, right into Montdene Drive, left into Road 702, left into Road 701, right into Road 751, right into Moorton Drive, left into Arena Park Drive, direct into Moorcross Drive, right into Crossmoor Drive, left into Moorcross Drive, right into Klaarwater Road, right into Link Road, proceed to Chatsworth Ridge Centre and return along the forward route in reverse to R. K. Khans Hospital in Chatsworth Circle
- 12.9 8. FROM RANK NO. 113 AT MONTFORD SHOPPING COMPLEX TO SEVEN TANKS, left into Road 701, right into Road 702, right into Road 704, right into Nature Reserve Road, proceed to Seven Tanks and return along the forward route in reverse to Rank No. 113 at Montford Shopping Complex.



LGKZNG27-2018-OCT

REGION: ALL

Application Number: APP0104185 Applicant: KM GOVENDER

ID NO. 8105085040086

3)

Association: CHATSWORTH MINIBUS ASSOCIATION

2) Gazette Number: LGKZNG27-2018-OCT

4) **Applicant Address:** 23 ARBENHOME CRESCENT ARENA PARK, CHATSWORTH DURBAN, KWA ZULU NATAL KWA-ZULU NATAL

4092

Existing Licence Holder: NOT APPLICABLE 5)

ID NO. NOT APPLICABLE

6) **Existing Licence Holder Address:**

NOT APPLICABLE

Type of application: NEW OPERATING LICENCE 7)

Operating Licence Number: LKNKZN0128818 8)

Vehicle Type: MINIBUS

1 X 15 (SEATED) + 0 (STANDING)

11) Region: NINGIZMU 2

12.1 APPROVED ROUTES

CHATSWORTH MINIBUS ASSOCIATION

1. FROM PRIVATE RANKING FACILITIES: CHECKERS CENTRE IN JOYHURST STREET TO SHALLCROSS RIDGE CENTRE in Link Road, turn right into Joyhurst Street, turn right into Chatsworth Circle, left into Croftdene Drive, right into Montdene Drive, left into Road 702, left into Road 701, right into Road 751, right into Moorton Drive, left into Arena Park Drive, direct to Moorcross Drive, right into Crossmoor Drive, left into Moorcross Drive, right into Klaarwater Road, right into Link Road, up until Shallcross Ridge Centre and return along the same route to Checkers Centre in Joyhurst Street.

- 12.2 2. FROM PRIVATE RANKING FACILITIES: CHECKERS CENTRE IN JOYHURST STREET TO LOTUS GARAGE IN CHATSWORTH MAIN ROAD, right Bhaktivedanta Swami Circle, right into Main Street, direct into Florence Nightingale Drive, left into Sunset Avenue, left into Erica Avenue, right into Syringa Avenue, left into Woohurst Drive, right into Collier Avenue, left into Chatsworth Main Road, and proceed to Lotus Garage and return along the forward route in reverse to Checkers Centre in Joyhurst Street.
- 12.3 3. FROM PRIVATE RANKING FACILITIES: CHECKERS CENTRE IN JOYHURST STREET TO SILVER GLEN SHOPPING MALL, right into Joyhurst Street, right into Chatsworth Circle, left into Croftdene Drive, right into Silverglen Drive, direct into Bull-Bull Drive, left into Havenside Drive, left into Summerfield Road, left into Pelican Drive, left into Silverglen Drive, and proceed into Silverglen Shopping Mall and return along the forward route in reverse to Checkers in Joyhurst Street.
- 12.4 4. FROM CHECKERS CENTRE IN JOYHURST STREET IN CHATSWORTH, TO DURBAN:

From Checkers Centre in Joyhurst Street, Chatsworth, right into Main Street, left into Chatsdene Street, right into Florence Nightingale Drive, left into Higginson Highway, right into Crossmoor Drive, left into Moorcross Drive, left into Road 1124 up until the corner with Klaarwater Drive, and return along Road 1124, left into Moorcross Drive, into Arena Park Drive, right into Moorton Drive, left into Road 751, left into Road 701, right into 702, right into Road 502, left into Road 501, right into Arena Park Drive, left into Chatsworth Circle, right into Main Street, into Road 301, right into Woodhurst Drive, into Collier Avenue, right into Chatsworth Main Road, into Pelican Drive, left into Havenside Drive, right into Impala Drive, right into Higginson Highway, into Grimbys Road, left into South Coast Road, right into Southern Freeway, left into Moore Road, right into Warwick Avenue, right into Alice Street, right into Soldiers Way, right into Pine Street Rank No. 84 or alternatively into Albert Street, then left into Prince Edward Street into Rank 116 and return along Prince Alfred, into Smith Street, into Southern Freeway and return along the forward route in reverse.



GAZETTE LGKZNG27-2018-

REGION: ALL

12.5 5. FROM CHECKERS CENTRE IN JOYHURST STREET IN CHATSWORTH, TO DURBAN:

From Checkers Centre in Joyhurst Street, Chatsworth, right into Main Street, left into Chatsdene Street, right into Florence Nightingale Drive, left into Higginson Highway, right into Crossmoor Drive, left into Moorcross Drive, left into Road 1124 up until the corner with Klaarwater Drive, and return along Road 1124, left into Moorcross Drive, into Arena Park Drive, right into Moorton Drive, left into Road 751, left into Road 701, right into 702, right into Road 502, left into Road 501, right into Arena Park Drive, left into Chatsworth Circle, right into Main Street, into Road 301, right into Woodhurst Drive, into Collier Avenue, right into Chatsworth Main Road, into Pelican Drive, left into Havenside Drive, right into Impala Drive, right into Higginson Highway, into Grimbys Road, left into South Coast Road, right into Southern Freeway, left into Moore Road, right into Warwick Avenue, right into Alice Street, right into Soldiers Way, right into Pine Street Rank No. 84 or alternatively into Albert Street, then left into Prince Edward Street into Rank 116 and return along Prince Alfred, into Smith Street, into Southern Freeway and return along the forward route in reverse.

12.6 RESTRICTIONS

- 1. Route 5 is limited 300 vehicles per day to be identified by the Taxi Association by means of an operational schedule which must be submitted to the Board and the Metro Police on a monthly basis or when a change occurs.
- 12.7 6. FROM RANK NO 80 AT R. K. KHANS HOSPITAL IN CHATSWORTH CIRCLE TO MOBENI HEIGHTS SHOPPING CENTRE IN IMPALA DRIVE, right into Chatsworth Circle, right into Florence Nightingale Drive, right into Westcliff Drive, direct into Pelican Drive, right into Havenside Drive, right into Impala Drive, into Mobeni Heights Shopping Centre and return along the forward route in reverse to R. K. Khan Hospital in Chatsworth Circle.
- 12.8 7. FROM RANK NO. 80 AT R. K. KHANS HOSPITAL IN CHATSWORTH CIRCLE TO CHATSWORTH RIDGE CENTRE IN LINK ROAD, left into Chatsworth Circle, left into Croftdene Drive, right into Montdene Drive, left into Road 702, left into Road 701, right into Road 751, right into Moorton Drive, left into Arena Park Drive, direct into Moorcross Drive, right into Crossmoor Drive, left into Moorcross Drive, right into Klaarwater Road, right into Link Road, proceed to Chatsworth Ridge Centre and return along the forward route in reverse to R. K. Khans Hospital in Chatsworth Circle
- 12.9 8. FROM RANK NO. 113 AT MONTFORD SHOPPING COMPLEX TO SEVEN TANKS, left into Road 701, right into Road 702, right into Road 704, right into Nature Reserve Road, proceed to Seven Tanks and return along the forward route in reverse to Rank No. 113 at Montford Shopping Complex.



LGKZNG27-2018-OCT

REGION: ALL

Application Number: APP0104186

Applicant: KM GOVENDER ID NO. 8105085040086

3)

Association: CHATSWORTH MINIBUS ASSOCIATION

2) Gazette Number: LGKZNG27-2018-OCT

4) **Applicant Address:** 23 ARBENHOME CRESCENT ARENA PARK, CHATSWORTH DURBAN, KWA ZULU NATAL KWA-ZULU NATAL

4092

Existing Licence Holder: NOT APPLICABLE 5)

ID NO. NOT APPLICABLE

6) **Existing Licence Holder Address:**

NOT APPLICABLE

Type of application: NEW OPERATING LICENCE 7) 8)

Operating Licence Number: LKNKZN0130139

Vehicle Type: MINIBUS 1 X 15 (SEATED) + 0 (STANDING)

11) Region: NINGIZMU 2

12.1 APPROVED ROUTES

CHATSWORTH MINIBUS ASSOCIATION

1. FROM PRIVATE RANKING FACILITIES: CHECKERS CENTRE IN JOYHURST STREET TO SHALLCROSS RIDGE CENTRE in Link Road, turn right into Joyhurst Street, turn right into Chatsworth Circle, left into Croftdene Drive, right into Montdene Drive, left into Road 702, left into Road 701, right into Road 751, right into Moorton Drive, left into Arena Park Drive, direct to Moorcross Drive, right into Crossmoor Drive, left into Moorcross Drive, right into Klaarwater Road, right into Link Road, up until Shallcross Ridge Centre and return along the same route to Checkers Centre in Joyhurst Street.

- 12.2 2. FROM PRIVATE RANKING FACILITIES: CHECKERS CENTRE IN JOYHURST STREET TO LOTUS GARAGE IN CHATSWORTH MAIN ROAD, right Bhaktivedanta Swami Circle, right into Main Street, direct into Florence Nightingale Drive, left into Sunset Avenue, left into Erica Avenue, right into Syringa Avenue, left into Woohurst Drive, right into Collier Avenue, left into Chatsworth Main Road, and proceed to Lotus Garage and return along the forward route in reverse to Checkers Centre in Joyhurst Street.
- 12.3 3. FROM PRIVATE RANKING FACILITIES: CHECKERS CENTRE IN JOYHURST STREET TO SILVER GLEN SHOPPING MALL, right into Joyhurst Street, right into Chatsworth Circle, left into Croftdene Drive, right into Silverglen Drive, direct into Bull-Bull Drive, left into Havenside Drive, left into Summerfield Road, left into Pelican Drive, left into Silverglen Drive, and proceed into Silverglen Shopping Mall and return along the forward route in reverse to Checkers in Joyhurst Street.
- 12.4 4. FROM CHECKERS CENTRE IN JOYHURST STREET IN CHATSWORTH, TO DURBAN:

From Checkers Centre in Joyhurst Street, Chatsworth, right into Main Street, left into Chatsdene Street, right into Florence Nightingale Drive, left into Higginson Highway, right into Crossmoor Drive, left into Moorcross Drive, left into Road 1124 up until the corner with Klaarwater Drive, and return along Road 1124, left into Moorcross Drive, into Arena Park Drive, right into Moorton Drive, left into Road 751, left into Road 701, right into 702, right into Road 502, left into Road 501, right into Arena Park Drive, left into Chatsworth Circle, right into Main Street, into Road 301, right into Woodhurst Drive, into Collier Avenue, right into Chatsworth Main Road, into Pelican Drive, left into Havenside Drive, right into Impala Drive, right into Higginson Highway, into Grimbys Road, left into South Coast Road, right into Southern Freeway, left into Moore Road, right into Warwick Avenue, right into Alice Street, right into Soldiers Way, right into Pine Street Rank No. 84 or alternatively into Albert Street, then left into Prince Edward Street into Rank 116 and return along Prince Alfred, into Smith Street, into Southern Freeway and return along the forward route in reverse.



GAZETTE LGKZNG27-2018-

REGION: ALL

12.5 5. FROM CHECKERS CENTRE IN JOYHURST STREET IN CHATSWORTH, TO DURBAN:

From Checkers Centre in Joyhurst Street, Chatsworth, right into Main Street, left into Chatsdene Street, right into Florence Nightingale Drive, left into Higginson Highway, right into Crossmoor Drive, left into Moorcross Drive, left into Road 1124 up until the corner with Klaarwater Drive, and return along Road 1124, left into Moorcross Drive, into Arena Park Drive, right into Moorton Drive, left into Road 751, left into Road 701, right into 702, right into Road 502, left into Road 501, right into Arena Park Drive, left into Chatsworth Circle, right into Main Street, into Road 301, right into Woodhurst Drive, into Collier Avenue, right into Chatsworth Main Road, into Pelican Drive, left into Havenside Drive, right into Impala Drive, right into Higginson Highway, into Grimbys Road, left into South Coast Road, right into Southern Freeway, left into Moore Road, right into Warwick Avenue, right into Alice Street, right into Soldiers Way, right into Pine Street Rank No. 84 or alternatively into Albert Street, then left into Prince Edward Street into Rank 116 and return along Prince Alfred, into Smith Street, into Southern Freeway and return along the forward route in reverse.

12.6 RESTRICTIONS

- 1. Route 5 is limited 300 vehicles per day to be identified by the Taxi Association by means of an operational schedule which must be submitted to the Board and the Metro Police on a monthly basis or when a change occurs.
- 12.7 6. FROM RANK NO 80 AT R. K. KHANS HOSPITAL IN CHATSWORTH CIRCLE TO MOBENI HEIGHTS SHOPPING CENTRE IN IMPALA DRIVE, right into Chatsworth Circle, right into Florence Nightingale Drive, right into Westcliff Drive, direct into Pelican Drive, right into Havenside Drive, right into Impala Drive, into Mobeni Heights Shopping Centre and return along the forward route in reverse to R. K. Khan Hospital in Chatsworth Circle.
- 12.8 7. FROM RANK NO. 80 AT R. K. KHANS HOSPITAL IN CHATSWORTH CIRCLE TO CHATSWORTH RIDGE CENTRE IN LINK ROAD, left into Chatsworth Circle, left into Croftdene Drive, right into Montdene Drive, left into Road 702, left into Road 701, right into Road 751, right into Moorton Drive, left into Arena Park Drive, direct into Moorcross Drive, right into Crossmoor Drive, left into Moorcross Drive, right into Klaarwater Road, right into Link Road, proceed to Chatsworth Ridge Centre and return along the forward route in reverse to R. K. Khans Hospital in Chatsworth Circle
- 12.9 8. FROM RANK NO. 113 AT MONTFORD SHOPPING COMPLEX TO SEVEN TANKS, left into Road 701, right into Road 702, right into Road 704, right into Nature Reserve Road, proceed to Seven Tanks and return along the forward route in reverse to Rank No. 113 at Montford Shopping Complex.



LGKZNG27-2018-OCT

REGION: ALL

Application Number: APP0104199

Applicant: ME BUTHELEZI 3) ID NO. 4505120276088

Association: BHOOLAS TAXI ASSOCIATION

Existing Licence Holder: NOT APPLICABLE **ID NO. NOT APPLICABLE**

7) Type of application: NEW OPERATING LICENCE

Vehicle Type: MINIBUS 11) Region: GREATER NORTH

9)

Gazette Number: LGKZNG27-2018-OCT 2)

4) **Applicant Address:** M435 NTUTHWANE RD **KWAMASHU** 4340

6) **Existing Licence Holder Address:** NOT APPLICABLE

Operating Licence Number: NOTAVAILABLE

10) 1 X 13 (SEATED) + 0 (STANDING)

BHOOLAS TAXI RANK TO TONGAAT VIA VERULAM. 12.1

> 2.1. FROM BHOOLAS TAXI RANK TURN LEFT INTO INDUSTRIAL PARK ROAD, PROCEED ALONG THEN DROP PASSENGERS TURN LEFT INTO PHOENIX HIGHWAY AND DRIVE STRAIGHT ALONG THIS ROAD UNTIL TURNING LEFT INTO NORTHEN DRIVE DROP OF PASSENGERS. lor

8)

TURN LEFT INTO FERNHAM DRIVE PICK N' DROP AND LEFT AGAIN INTO LENHAM DRIVE. THEN TURN LEFT INTO NORTHEN DRIVE (PICK & DROP) AND LEFT AGAIN INTO R102 TOWARDS VERULAM DROP OFF ONLY. TURN RIGHT INTO WICK STREET AND LEFT INTO IRELAND STREET AND TURN LEFT INTO VERULAM TAXI RANK. FROM VERULAM (DROP OFF) TURN LEFT INTO IRELAND STREET AND LEFT INTO MOSS STREET. PROCEED RIGHT INTO SHALIMAR ROAD THEN RIGHT INTO VINCENT DICKENS ROAD THEN LEFT INTO R102 TOWARDS TONGAAT BECOMING MAIN ROAD. TURN LEFT INTO MARKET LANE THEN DRIVE STRAIGHT INTO TONGAAT TAXI RANK LOAD AND BACK TO BHOOLAS DOING THE SAME ROUTE.

- 2. ALTERNATIVE ROUTE TO TONGAAT VIA VERULAM.
- 2.2. FROM BHOOLAS TAXI RANK TURN RIGHT INTO INDUSTRIAL PARK ROAD THEN LEFT TURN INTO AN ON RAMP TO M25.TURN LEFT INTO N2 FREEWAY AND THEN LEFT INTO M41/ R102 TOWARDS VERULAM RIGHT NORTHEN DRIVE DROP OFF ONLY, LEFT OLD MAIN ROAD AND LEFT UMDLOTI LINK/ M27 THEN PROCEED ALONG USING THE FORWARD ROUTE AS STATED ABOVE, OR

PROCEED ALONG INDUSTRIAL PARK DRIVE THEN TURN LEFT INTO M25 AND LEFT INTO R102 PASS THROUGH TO WHITEHOUSE IN PHOENIX AND THEN PROCEED ALONG R102 TOWARDS VERULAM TAXI RANK DROP OFF AND PROCEED TO TONGAAT LEFT INTO IRELAND STREET, INTO MOSS STREET. FROM VERULAM (DROP OFF) TURN LEFT INTO IRELAND STREET AND LEFT INTO MOSS STREET. PROCEED RIGHT INTO SHALIMAR ROAD THEN RIGHT INTO VINCENT DICKENS ROAD THEN LEFT INTO R102 TOWARDS TONGAAT BECOMING MAIN ROAD. TURN LEFT INTO MARKET LANE THEN DRIVE STRAIGHT INTO TONGAAT TAXI RANK LOAD AND BACK TO BHOOLAS DOING THE SAME ROUTE.

FROM TONGAAT TAXI RANK TURN RIGHT INTO MARKET LANE THEN RIGHT INTO MAIN ROAD BECOMING R102 THEN DRIVE BACKWARDS USING THE SAME FORWARD ROUTE.

2.3 ALTERNATIVE REVERSE BOUTE

FROM TONGAAT TAXI RANK TURN RIGHT INTO MARKET LANE THE LEFT INTO MAIN ROAD AND THEN RIGHT INTO WATSON HIGHWAY. TURN RIGHT INTO N2 FREEWAY ON RAMP. PROCEED ALONG N2 FREEWAY AND THEN TURN RIGHT AND JOIN M25 TOWARDS KWAMASHU THEN PROCEED ALONG UNTIL TURNING RIGHT INTO INDUSTRIAL PARK ROAD ON THE LEFT.



LGKZNG27-2018-OCT

REGION: ALL

12.2 BHOOLAS TAXI RANK TO PHOENIX PLAZA.

FROM BHOOLAS TAXI RANK TURN LEFT INTO INDUSTRIAL ROAD THEN LEFT AGAIN INTO PHOENIX HIGHWAY PROCEED ALONG AND TURN RIGHT INTO RYDALVALE DRIVE THEN LEFT INTO PARTHENON STREET PICK AND DROP. TURN RIGHT INTO PANDORA STREET THEN TURN LEFT AND DRIVE INTO PHOENIX TAXI RANK OR ALTERNATIVELY, PROCEED ALONG RYDAVALE DRIVE AND TURN LEFT INTO LONGCROFT DRIVE AND LEFT INTO PHOENIX HIGHWAY, LEFT INTO PARTHENON STREET AND LEFT INTO PANDORA STREET DROP OF PASSENGERS THEN TURN LEFT INTO THE PHOENIX TAXI RANK PICK UP PASSENGERS AND RETURN BACK TO BHOOLAS TAXI RANK DOING THE SAMETHING.

REVERSE ROUTE.

FROM PHOENIX TAXI RANK DRIVE BACKWARDS USING THE SAME FORWARD ROUTE.

. ALTERNATIVE ROUTE: VIA GOOLAM'S SUPERMARKET AND OHLANGA CASH & CARRY.
DRIVE ALONG INDUSTRIAL PARK ROAD, TURN LEFT INTO FERNHAM DRIVE AND LEFT AGAIN INTO
GILHAM AVENUE AND DRIVE ALONG AS STATED IN ROUTE 3 ABOVE AND DRIVE BACK ALONG
WESTHAM DRIVE THEN LEFT INTO LENHAM DRIVE AND RIGHT INTO NORTHEN DRIVE. THEN LEFT INTO
PHOENIX HIGHWAY RIGHT INTO PARTHERNON STREET THEN LEFT INTO PHOENIX PLAZA.

12.3 3. BHOOLAS TAXI RANK TO WHITE HOUSE, PHOENIX.

FROM BHOOLAS TAXI RANK TURN LEFT INTO PHOENIX INDUSTRIAL ROAD AND THEN RIGHT INTO ABERDARE DRIVE TURN LEFT ALONG ABERDARE DRIVE AND FINALLY TURN RIGHT INTO PHOENIX HIGHWAY. RIGHT INTO STONEBRIDGE DRIVE AND THEN LEFT INTO R102.

ALTERNATIVELY.

DRIVE ALONG PHOENIX HIGHWAY FROM ABERDARE DRIVE AND PROCEED STRAIGHT THEN FINALLY TURN LEFT INTO R102.TURN LEFT INTO MARSHALL DRIVE, RIGHT INTO BURNSIDE ROAD AND THEN RIGHT INTO FIELD ROAD, RIGHT INTO SIPHOSETHU DRIVE AND THEN LEFT INTO SUGAR MILL WAY. PROCEED TO JOIN GOLF COURSE DRIVE RIGHT INTO FLANDERS DRIVE, TURN AROUND AT MONTGOMERY DRIVE THEN TURN LEFT INTO GOLF COURSE DRIVE THEN LEFT INTO CORNUBIA DRIVE AND RIGHT INTO HILLHEAD ROAD THEN TURN LEFT INTO R102 DRIVE ALONG AND PARK AT WHITEHOLISE

ALTERNATIVE ROUTE:

FROM BHOOLAS TAXI RANK TURN RIGHT INTO INDUSTRIAL PARK ROAD AND LEFT INTO M25 PROCEED STRAIGHT AND TURN LEFT INTO R102 THEN DRIVE ALONG TO WHITEHOUSE.
REVERSE ROUTE:

FROM WHITEHOUSE PROCEED ALONG R102 THEN TURN RIGHT M25 AND DRIVE STRAIGHT BACK TO THE STARTING POINT USING THE SAME FORWARD ROUTE OR ALTERNATIVELY, USE THE FORWARD ROUTE AS STATED ABOVE IN 4.

3. BHOOLAS TAXI RANK TO WHITE HOUSE, PHOENIX.

FROM BHOOLAS TAXI RANK TURN LEFT INTO PHOENIX INDUSTRIAL ROAD AND THEN RIGHT INTO ABERDARE DRIVE TURN LEFT ALONG ABERDARE DRIVE AND FINALLY TURN RIGHT INTO PHOENIX HIGHWAY, RIGHT INTO STONEBRIDGE DRIVE AND THEN LEFT INTO R102 AND PROCEED TO WHITE HOUSE SHOPPING CENTRE.

ALTERNATIVE ROUTE:

FROM BHOOLAS TAXI RANK TURN RIGHT INTO INDUSTRIAL PARK ROAD AND LEFT INTO M25 PROCEED STRAIGHT AND TURN LEFT INTO R102 THEN DRIVE ALONG TO WHITEHOUSE.
REVERSE ROUTE:

FROM WHITEHOUSE PROCEED ALONG R102 THEN TURN RIGHT M25 AND DRIVE STRAIGHT BACK TO THE STARTING POINT USING THE SAME FORWARD ROUTE OR ALTERNATIVELY, USE THE SAME FORWARD ROUTE AS STATED IN 2 ABOVE.



LGKZNG27-2018-OCT

REGION: ALL

12.4 4.BHOOLAS STORE TO VERULAM VIA PHOENIX RESIDENTIAL AREA.

FROM BHOOLAS TAXI RANK TURN LEFT INTO INDUSTRIAL PARK ROAD PROCEED ALONG THEN TURN LEFT INTO PHOENIX HIGHWAY AND PROCEED STRAIGHT AND TURN LEFT INTO NORTHEN DRIVE, PROCEED UNTIL R102 AND TURN LEFT INTO IT, TURN RIGHT INTO WICK STREET AND LEFT INTO AND LEFT INTO IRELAND STREET AND LEFT INTO VERULAM TAXI RANK.

OR

ALTERNATIVELY FROM BHOOLAS RANK , TURN LEFT INTO INDUSTRIAL PARK ROAD AND LEFT INTO FERNHAM DRIVE AND LEFT AGAIN INTO LEBNHAM DRIVE , THEN TURN LEFT INTO NORTHEN DRIVE AND LEFT AGAIN INTO R102 TOWARDS VERULAM , INTO WICKS STREET AND LEFT INTO IRELAND AND LEFT INTO VERULAM TAXI RANK.



LGKZNG27-2018-OCT

REGION: ALL

Application Number: APP0104206

3) Applicant: X ZONDO ID NO. 5104115229085

Association: BERGVILLE TAXI ASSOCIATION

2) Gazette Number: LGKZNG27-2018-OCT

4) Applicant Address: P.O.BOX 397 BERGVILLE KWAZULU NATAL

8)

10)

5) Existing Licence Holder: NOT APPLICABLE

ID NO. NOT APPLICABLE

Existing Licence Holder Address: NOT APPLICABLE 6)

Type of application: NEW OPERATING LICENCE 7)

1 X 15 (SEATED) + 0 (STANDING)

Operating Licence Number: NOTAVAILABLE

Vehicle Type: MINIBUS

11) Region: UTHUKELA

12.1 FROM MAMFEMFETHENI TAXI RANK STRAIGHT WITH P394, TURN RIGHT TO P11-1, TURN RIGHT TO WEST STREET, TURN LEFT TO BERGVILLE TAXI RANK AND RETURN ON THE SAME ROUTE.



LGKZNG27-2018-OCT

REGION: ALL

Application Number: APP0104211

3) Applicant: EL MSIMANGA ID NO. 6901285351089

Association: NTUZUMA TAXI ASSOCIATION

5) Existing Licence Holder: NOT APPLICABLE

ID NO. NOT APPLICABLE

7) Type of application: NEW OPERATING LICENCE Vehicle Type: MINIBUS

11) Region: GREATER NORTH

Gazette Number: LGKZNG27-2018-OCT 2)

4) **Applicant Address:** G 607 MTATHELI RD NTUZUMA KWAZULU NATAL 4359

Existing Licence Holder Address: NOT APPLICABLE

8) Operating Licence Number: 1358288

1 X 15 (SEATED) + 0 (STANDING)

12.1 FROM APPROVED TAXI RANK IN NTUZUMA TO POINTS WITHIN THE PROVINCE OF KZN ONLY. NO PICKING UP OR SETTING DOWN OF PASSENGERS EN ROUTE.

12.2 DURBAN METRO TO NTUZUMA

> FROM SOLDIER'S WAY TAXI RANK RIGHT INTO FIELD STREET INTO ALBERT STREET INTO UMGENI ROAD INTO NORTH COAST ROAD INTO KWAMASHU HIGHWAY (M25) LEFT INTO NTUZUMA ACCESS ROAD ALONG NTUZUMA ACCESS ROAD RIGHT INTO ITHENDELE DRIVE AND PROCEED TO NTUZUMA ALONG ANY OF THE INNER CIRLE ROUTES WITHIN NTUZUMA.

FROM CENTENARY ROAD TAXI RANK RIGHT INTO MARKET ROAD LEFT INTO ALICE STREET LEFT INTO ALBERT STREET INTO UMGENI ROAD INTO NORTH COAST ROAD INTO KWAMASHU HIGHWAY (M25) AND PROCEED TO THE END POINT ALONG ROUTES IN 5.1 ABOVE.

FROM SOLDIER'S WAY TAXI RANK RIGHT INTO FIELD STREET LEFT INTO LEOPOLD STREET INTO CANONGATE ROAD OR FROM CENTENARY ROAD TAXI RANK RIGHT INTO MARKET ROAD RIGHT INTO LEOPOLD STREET INTO CANONGATE ROAD INTO THE WESTERN FREEWAY (N3) INTO THE N2 LEFT INTO KWAMASHU HIGHWAY (M25) AND PROCEED TO THE END POINT ALONG ROUTES IN 5.1 ABOVE.

12.3 FROM ITHENDELE DRIVE TAXI RANK NEAR KWANOZAZA SHOPPING CENTRE ALONG ANY OF ROUTES (S) 1 TO 4 ABOVE INTO NTUZUMA ACESS ROAD RIGHT INTO KWAMASHU HIGHWAY (M25) INTO NORTH COAST ROAD INTO UMGENI ROAD (PROCEED TO SOLDIER'S WAY AND TO SOLDIER'S WAY TAXI RANK OR RIGHT INTO LEOPOLD STREET STREET RIGHT INTO WARWICK AVENUE INTO CENTENARY ROAD AND PROCEED TO CENTENARY ROAD TAXI RANK.

FROM ITHENDELE DRIVE TAXI RANK NEAR KWANOZAZA SHOPPING CENTRE ALONG ANY OF THE INNER CIRCLE ROUTES WITHIN NTUZUMA AS PER ROUTES 1 TO 4 ABOVE INTO KWAMASHU HIGHWAY (M25) RIGHT INTO THE N2 LEFT INTO INANDA ROAD (M21) INTO SEA COW LAKE ROAD RIGHT INTO NORTH COAST ROAD AND PROCEED TO THE END POINTS AS IN 1.1 ABOVE.

FROM THE STATING POINT IN 1.1 ABOVE INTO KWAMASHU HIGHWAY (M25 RIGHT INTO THE N2 LEFT INTO INANDA ROAD (M21) OFF RAMP LEFT INTO UMGENI ROAD (M19) ALONG UMGENI ROAD AND PROCEED TO THE END POINTS AS IN 1.1

FROM THE STARTING POINT IN 1.1 ABOVE INTO KWAMASHU HIGHWAY RIGHT INTO THE N2 ALONG THE N2 LEFT INTO THE N3 ALONG THE N3 INTO OLD DUTCH ROAD (LEFT INTO CENTENARY ROAD AND PROCEED TO CENTENARY ROAD TAXI RANK OR INTO ALICE STREET RIGHT INTO SOLDIER'S WAY AND PROCEED TO SOLDIER'S WAY TAXI RANK.

FROM THE STARTING POINT IN 1.1 ABOVE INTO KWAMASHU HIGHWAY (M25) INTO NORTH COAST ROAD INTO UMGENI ROAD LEFT INTO ARGYLE ROAD RIGHT INTO BRICKHILL ROAD INTO POINT ROAD RIGHT INTO BAY TERRACE RIGHT INTO STANGER STREET LEFT INTO ORDNANCE ROAD LEFT INTO SOLDIER'S WAY RIGHT INTO QUEEN STREET RIGHT INTO FIELD STREET AND PROCEED TO SOLDIER'S WAY TAXI RANK OR INTO LEOPOLD STREET RIGHT INTO WARWICK AVENUE INTO CENTENARY ROAD AND PROCEED TO CENTENARY ROAD TAXI RANK.



LGKZNG27-2018-OCT

REGION: ALL

12.4 NTUZUMA TO PINETOWN

FROM THE STARTING POINT ON ITHENDELE DRIVE NEAR KWANOZAZA SHOPPING CENTRE ALONG ANY OF THE INNER CIRCLE ROUTES 1 TO 4 WITHIN NTUZUMA TOWNSHIP ALONG ITHENDELE DRIVE LEFT INTO NTUZUMA ACCEDD ROAD RIGHT INTO KWAMASHU HIGHWAY (M25) TURN RIGHT INTO THE N2 ALONG THE N2 LEFT INTO INANDA ROAD (M21) OFF RAMP RIGHT INTO UMGENI ROAD (M19) INTO ST JOHNS AVENUE RIGHT INTO OLD MAIN ROAD LEFT INTO MOODIE STREET RIGHT INTO HILL STREET AND PROCEED TO THE END POINT ON HILL STREET.

FROM THE STARTING POINT ABOVE ALONG THE ROUTES INDICATED ABOVE RIGHT INTO THE N2 ALONG THE N2 INTO THE N3 INTO THE M13 RIGHT INTO OLD MAIN ROAD RIGHT INTO MOODIE STREET RIGHT INTO HILL STREET AND PROCEED TO THE END POINT ON HILL STREET.

AND

FROM THE STARTING POINT ABOVE ALONG THE ROUTES INDICATED ABOVE RIGHT INTO UMGENI ROAD (M19) ALONG THE M19 RIGHT INTO OTTO VOLEK ROAD LEFT INTO SHEPSTONE ROAD LEFT INTO REGENT STREET RIGHT INTO CHELSEA AVENUE LEFT INTO CHELSEA AVENUE LEFT INTO ESCOM ROAD RIGHT INTO OLD MAIN ROAD RIGHT INTO TRAFFORD ROAD LEFT INTO HILLCLIMB ROAD LEFT INTO KYALAMI ROAD INTO CIRCUIT ROAD LEFT INTO MALCOLM ROAD LEFT INTO ALBERT ROAD LEFT INTO ALEXANDER ROAD LEFT INTO OLD MAIN ROAD RIGHT INTO MOODIE STREET RIGHT INTO HILL STREET AND PROCEED TO THE TAXI RANK ON HILL STREET.

12.5 NTUZUMA TO PHOENIX (UMHLANGA)

FROM THE STARTING POINT (ITHENDELE DRIVE TAXI RANK)NEAR KWANOZAZA SHOPPING CENTRE ALONG ANY OF THE INNER CIRCLE ROUTES 1 TO 4 WITHIN NTUZUMA TOWNSHIP ALONG ITHENDELE DRIVE LEFT INTO NTUZUMA ACCESS ROAD INTO INDUSTRIAL PARK ROAD LEFT INTO PHOENIX HIGHWAY RIGHT INTO M41 LEFT INTO UMHLANGA ROCKS DRIVE INTO LIGHTHOUSE ROAD LEFT INTO TANAGER WAY RIGHT INTO LAGOON DRIVE RIGHT INTO LIGHT HOUSE ROAD LEFT INTO AN ON RAMP TO THE M4 RIGHT INTO ARGYLE ROAD LEFT INTO UMGENI ROAD LEFT INTO UMGENI ROAD AND PROCEED TO THE RANK (S) AS PER ANY OF THE ROUTES (1.1 TO 1.5) ALTERNATIVE ROUTE ALONG THE M25 LEFT INTO THE N2 RIGHT INTO THE M41 AND PROCEED AS PER THE ABOVE ROUTE.

12.6 NTUZUMA TO VERULAM

FROM THE STARTING POINT (ITHENDELE DRIVE TAXI RANK) NEAR KWANOZAZA SHOPPING CENTRE ALONG ANY OF THE INNER CIRCLE ROUTES WITHIN NTUZUMA TOWNSHIP ALONG ITHENDELE DRIVE LEFT INTO NTUZUMA ACCESS ROAD RIGHT INTO KWAMASHU HIGHWAY (M25) ALONG THE M25 LEFT INTO R102 PASS WHITE HOUSE SHOPPING CENTRE ALONG R102 RIGHT INTO WICK STREET LEFT INTO IRELAND STREET AND PROCEED TO AN APPROVED TAXI RANK ON IRELAND STREET.

ALTERNATIVE BOUTE

ALONG THE SAME ROUTE ABOVE INTO NTUZUMA ACCESS ROAD INTO INDUSTRIAL PARK ROAD LEFT INTO PHOENIX HIGHWAY LEFT INTO R102 AND PROCEED TO VERULAM AS PER THE ABOVE ROUTE.

RESTRICTION: NO PICKING UP OF PASSENGERS ON PHOENIX HIGHWAY.

12.7 FROM NTUZUMA TAXI RANK THEN ITHENDELE DRIVE TAXI RANK NEAR ENGINE GARAGE ALONG NTUZUMA INNER CIRCLE AND NTUZUMA ACCESS ROAD PICK AND DROP AND RETURN NTUZUMA ACCESS TO BRIDGE CITY BOULEYARD TURN RIGHT TO IQOLA ROAD STRAIGHT UP TO BRIDGE CITY RANK

ALTERNATIVE ROUTE TURN RIGHT ISIMBA AVENUE, TURN LEFT UFUDU, TURN RIGHT TO NOGWAJA STREET TURN LEFT IBULULU AVENUE TURN RIGHT IMVUMI CRESCENT TURN RIGHT AT THE ROBOT TO BHEJANE STREET, TURN RIGHT INGWE LANE, TURN RIGHT INGWE LANE, TURN RIGHT IMBABALA LANE TURN RIGHT UNOGWAJA STREET DOWN TO BRIDGE CITY PARKING TURN RIGHT INKUNZANA ROAD TURN RIGHT INDLANZI LANE PICK AND RETURN ALONG THE SAME ROUTE.



LGKZNG27-2018-OCT

REGION: ALL

12.8 KWAMASHU TO NTUZUMA

FROM KWAMASHU MAIN TAXI RANK ON MALANDELA ROAD, INTO BHEJANE ROAD, LEFT INTO NYALA ROAD, INTO ITHENDELE DRIVE AND PROCEED TO THE INNER CIRCLE ROUTES WITHIN NTUZUMA AND TO THE RANK ON ITHENDELE DRIVE NEAR BHEKUZULU DRIVE.

6.1.1 ALTERNATIVE ROUTE

FROM KWAMASHU MAIN TAXI RANK ON MALANDELA ROAD, INTO BHEJANE ROAD, LEFT INTO NYALA ROAD, INTO UNDIYAZANA GROVE, INTO INGCEBO DRIVE, RIGHT INTO IBHUCU DRIVE, RIGHT INTO UMBHALANE, RIGHT INTO IHOBHE AVENUE, LEFT INTO ITHENDELE DRIVE AND PROCEED TO THE INNER CIRCLE ROUTES WITHIN NTUZUMA TAKE-OUT AND TO THE END POINT ON ITHENDELE DRIVE NEAR BHEKUZULU DROVE.

6.2. BESTER'S TAXI RANK TO NTUZUMA

FROM BESTER'S TAXI RANK, LEFT INTO NTUZUMA ACCESS ROAD, RIGHT INTO ITHENDELE DRIVE AND PROCEED TO ANY OF THE INNER CIRCLE ROUTE(S) 1 TO 4 ABOVE, AND TO THE END POINT ON ITHENDELE DRIVE AND BHEKUZULU DRIVE TAXI RANK.

6.3. KWAMASHU CROSSROADS TO NTUZUMA

FROM KWAMASHU CROSSROADS TAXI RANK, LEFT INTO MALANDELA ROAD, LEFT INTO KWAMASHU HIGHWAY (M25), LEFT INTO NTUZUMA ACCESS ROAD, RIGHT INTO ITHENDELE DRIVE AND PROCEED TO ANY OF THE INNER CIRCLE ROUTE(S) 1 TO 4 ABOVE, UNTIL THE END POINT ON ITHENDELE NEAR BHEKUZULU DRIVE TAXI RANK.



LGKZNG27-2018-OCT

REGION: ALL

12.9 1. NTUZUMA TO DURBAN

FROM NTUZUMA TAXI RANK TO LHOBHE ROAD LEFT TO MBALANE ROAD (PICK UP PASSENGERS), LEFT TO LBHUCE DRIVE PICK AND DROP, RIGHT TO INGCEBO DRIVE PICK AND DROP, RIGHT TO MTHELEKISI (PICK AND DROP), RIGHT TO MADAMFANA (PICK AND DROP), RIGHT TO LBHUCE DRIVE (PICK AND DROP), LEFT TO INGCEBO DRIVE (PICK AND DROP), RIGHT TO NDIYAZANA (PICK AND DROP), LEFT TO INGCEBO DRIVE (PICK UP PASSENGERS), RIGHT TO INTSISHO PASS NTUZUMA POLICE STATION LEFT TO UNNAMED ROAD RIGHT TO LBHUCE (PICK UP PASSENGERS) RIGHT TO XAMU (PICK UP), LEFT TO LHOBHE PICK AND DROP PASSENGERS), LEFT TO ITHENDELE DRIVE (PICK AND DROP) AND TURN BACK TO ENGEN GARAGE WITH ITHENDELE DRIVE (PICK UP PASSENGERS) LEFT TO IVONDWE (PICK AND DROP), RIGHT TO BUHLE BODWA WALK (PICK AND DROP), RETURN WITH BUHLE BODWA WALK (PICK AND DROP) LEFT TO ITHENDELE DRIVE (PICK AND DROP) LEFT TO ITHENDELE DRIVE (PICK AND DROP) RETURN AND WHEN REACHING SANDLWANA DRIVE, LEFT TO ITHENDELE DRIVE (PICK AND DROP) PASS NTUZUMA TAXI RANK, LEFT TO KING DINUZULU DRIVE (PICK AND DROP), AND TURN BACK TO SINAMUVA DRIVE (PICK AND DROP), RETURN TO KING DINUZULU DRIVE (PICK AND DROP), LEFT TO XOLANI NGCOBO WALK (PICK AND DROP) RIGHT TO SIQUBUQUBU ROAD (PICK AND DROP), RIGHT TO UNNAMED ROAD (PICK AND DROP), RIGHT TO UNNAMED ROAD (PICK AND DROP), RIGHT TO UNNAMED ROAD (PICK AND DROP), RIGHT TO NKATHAZO ROAD (NEW ROAD-PICK AND DROP) TURN RIGHT THEN IMMEDIATE LEFT TO ITHENDELE DRIVE (PICK UP AND DROP), THEN LEFT TO NTUZUMA ACCESS (NHLUNWANE) PICK AND DROP.

ALTERNATIVE ONE

FROM NTUZUMA ACCESS (NHLUNGWANE) TURN RIGHT TO M25, RIGHT TO N2, LEFT TO INANDA ROAD (M21), INTO SEA COW LAKE, RIGHT TO NORTH COAST ROAD AND PROCEED TO CENTENARY ROAD TAXI RANK AND RETURN TO NTUZUMA ON THE SAME ROUTE.

ALTERNATIVE TWO:

FROM NTUZUMA ACCESS, TURN RIGHT TO M25, INTO N2, LEFT TO INANDA ROAD (M21) OFF RAMP AND LEFT TO UMNGENI ROAD (M19), AND PROCEED TO CENTENARY ROAD TAXI RANK AND RETURN TO NTUZUMA ON THE SAME ROUTE.

ALTERNATIVE THREE:

FROM NTUZUMA ACCESS TURN RIGHT TO M25, RIGHT TO N2, LEFT TO N3 INTO OLD DUTCH ROAD, INTO ALICE STREET, RIGHT TO SOLDIERS WAY AND PROCCED TO SOLDIERS WAY TAXI RANK AND RETURN TO NTUZUMA ON THE SAME ROUTE.

ALTERNATIVE FOUR:

FROM NTUZUMA ACCESS (NHLUNGWANE), RIGHT TO M25, RIGHT TO N2, RIGHT TO NORTH COAST ROAD, TO UMNGENI LEFT TO ARGYLE ROAD, RIGHT TO BRICKFIELD, INTO POINT ROAD, RIGHT TO BAY TERRACE, RIGHT TO STANGER STREET, LEFT TO ORDINANCE ROAD, LEFT TO SOLDIERS WAY, RIGHT TO QUEEN STREET, RIGHT TO FIELD STREET AND PROCEED TO



LGKZNG27-2018-OCT

REGION: ALL

12.10 2. NTUZUMA TO CROSSROAD

FROM NTUZUMA TAXI RANK TO LHOBHE ROAD LEFT TO MBALANE ROAD (PICK UP PASSENGERS), LEFT TO IBHUCE DRIVE PICK AND DROP, RIGHT TO INGCEBO DRIVE PICK AND DROP, RIGHT TO MTHELEKISI (PICK AND DROP), RIGHT TO MADAMFANA (PICK AND DROP), RIGHT TO IBHUCE DRIVE (PICK AND DROP), LEFT TO INGCEBO DRIVE (PICK AND DROP), RIGHT TO NDIYAZANA (PICK AND DROP), LEFT TO ÍNGCEBO DRIVE (PICK UP PÄSSENGERS), RIGHT TO INTSISHO PASS NTUZUMA POLICE STATION LEFT TO UNNAMED ROAD RIGHT TO IBHUCE (PICK UP PASSENGERS) RIGHT TO XAMU (PICK UP), LEFT TO LHOBHE PICK AND DROP PASSENGERS), LEFT TO ITHENDELE DRIVE(PICK AND DROP) AND TURN BACK TO ENGEN GARAGE WITH ITHENDELE DRIVE (PICK UP PASSENGERS) LEFT TO IVONDWE (PICK AND DROP), RIGHT TO BUHLE BODWA WALK (PICK AND DROP), RETURN WITH BUHLE BODWA WALK (PICK AND DROP) LEFT TO IVONDWE (PICK AND DROP) LEFT TO ITHENDELE DRIVE (PICK AND DROP) LEFT TO BHEKUZULU DRIVE (PICK AND DROP), RETURN AND WHEN REACHING SANDLWANA DRIVE, LEFT TO ITHENDELE DRIVE (PICK AND DROP) PASS NTUZUMA TAXI RANK, LEFT TO KING DINUZULU DRIVE (PICK AND DROP), AND TURN TO SINAMUVA DRIVE (PICK AND DROP), RETURN TO KING DINUZULU DRIVE (PICK AND DROP), LEFT TO XOLANI NGCOBO WALK (PICK AND DROP) RIGHT TO SIQUBUQUBU ROAD (PICK AND DROP), RIGHT TO UNNAMED ROAD (PICK AND DROP), RIGHT TO NKATHAZO ROAD (NEW ROAD- PICK AND DROP), TURN RIGHT THEN IMMEDIATE LEFT TO ITHENDELE DRIVE (PICK UP AND DROP), THEN LEFT TO NTUZUMA (NHLUNGWANE) PICK AND DROP, RIGHT TO M25 OFF RAMP ON CURNICK NDLOVU WAY, DROP OFF PASSENGERS RIGHT TO MALANDELA ROAD INTO CROSSROAD TAXI RANK AND RETURN ON THE SAME ROUTE.

12.11 3. NTUZUMA TO INDUSTRIAL PARK

FROM NTUZUMA TAXI RANK TO IHOBHE ROAD LEFT TO MBALANE ROAD (PICK UP PASSENGERS), LEFT TO IBHUCE DRIVE PICK AND DROP, RIGHT TO INGCEBO DRIVE PICK AND DROP, RIGHT TO MTHELEKISI (PICK AND DROP), RIGHT TO MADAMFANA (PICK AND DROP), RIGHT TO IBHUCE DRIVE (PICK AND DROP), LEFT TO INGCEBO DRIVE (PICK AND DROP), RIGHT TO NDIYAZANA (PICK AND DROP), LEFT TO INGCÉBO DRIVE (PICK UP PASSENGERS), RIGHT TÓ INTSISHO PASS NTUZÙMA POLICE STATION LEFT TO UNNAMED ROAD RIGHT TO IBHUCE (PICK UP PASSENGERS) RIGHT TO XAMU (PICK UP), LEFT TO IHOBHE PICK AND DROP PASSENGERS), LEFT TO ITHENDELE DRIVE (PICK AND DROP) AND TURN BACK TO ENGEN GARAGE WITH ITHENDELE DRIVE (PICK UP PASSENGERS) LEFT TO IVONDWE (PICK AND DROP), RIGHT TO BUHLE BODWA WALK (PICK AND DROP), RETURN WITH BUHLE BODWA WALK (PICK AND DROP) LEFT TO IVONDWE (PICK AND DROP) LEFT TO ITHENDELE DRIVE (PICK AND DROP) LEFT TO BHEKUZULU DRIVE (PICK AND DROP), RETURN AND WHEN REACHING SANDLWANA DRIVE, LEFT TO ITHENDELE DRIVE (PICK AND DROP) PASS NTUZUMA TAXI RANK, LEFT TO KING DINUZULU DRIVE (PICK AND DROP), AND TURN TO SINAMUVA DRIVE (PICK AND DROP), RETURN TO KING DINUZULU DRIVE (PICK AND DROP), LEFT TO XOLANI NGCÒBO WALK (PICK AND DROP) RIGHT TO SIQUBUQUBU ROAD (PICK AND DROP), RIGHT TO UNNAMED ROAD (PICK AND DROP), RIGHT TO NKATHAZO ROAD (NEW ROAD- PICK AND DROP), TURN RIGHT THEN IMMEDIATE LEFT TO ITHENDELE DRIVE (PICK UP AND DROP),THEN LEFT TO NTUZUMA ACCESS (NHLUNGWANE) PICK AND DROP, RIGHT TO M25 ,TO HUNSLET ROAD AND RIGHT TO ABERDINE ROAD , PICK AND DROP AND RETURN TO NTUZUMA ON THE SAME ROUTE.



LGKZNG27-2018-OCT

REGION: ALL

12.12 4. NTUZUMA TO KWAMASHU

FROM NTUZUMA TAXI RANK TO IHOBHE ROAD LEFT TO MBALANE ROAD (PICK UP PASSENGERS), LEFT TO IBHUCE DRIVE PICK AND DROP, RIGHT TO INGCEBO DRIVE PICK AND DROP, RIGHT TO MTHELEKISI (PICK AND DROP), RIGHT TO MADAMFANA (PICK AND DROP), RIGHT TO IBHUCE DRIVE (PICK AND DROP), LEFT TO ÍNGCEBO DRIVE (PICK AND DROP), RIGHT TO NDIYAZANA (PICK AND DROP), LEFT TO INGCÉBO DRIVE (PICK UP PASSENGERS), RIGHT TŐ INTSISHO PASS NTUZÙMA POLICE STAŤÍON LEFT TO UNNAMED ROAD RIGHT TO IBHUCE (PICK UP PASSENGERS) RIGHT TO XAMU (PICK UP), LEFT TO IHOBHE PICK AND DROP PASSENGERS, LEFT TO ITHENDELE DRIVE (PICK AND DROP) AND TURN BACK TO ENGEN GARAGE WITH ITHENDELE DRIVE (PICK UP PASSENGERS) LEFT TO IVONDWE (PICK AND DROP), RIGHT TO BUHLE BODWA WALK (PICK AND DROP), RETURN WITH BUHLE BODWA WALK (PICK AND DROP) LEFT TO IVONDWE (PICK AND DROP) LEFT TO ITHENDELE DRIVE (PICK AND DROP) LEFT TO BHEKUZULU DRIVE (PICK AND DROP), RETURN AND WHEN REACHING SANDLWANA DRIVE, LEFT TO ITHENDELE DRIVE (PICK AND DROP) PASS NTUZUMA TAXI RANK, LEFT TO KING DINUZULU DRIVE (PICK AND DROP), AND TURN BACK TO SINAMUVA DRIVE (PICK AND DROP), RETURN TO KING DINUZULU DRIVÉ (PICK AND DROP), LEFT TO XOLANI NGCOBO WALK (PICK AND DROP) RIGHT TO SIQUBUQUBU ROÀD (PICK AND DROP), RIGHT TO UNNAMED ROAD (PICK AND DROP), RIGHT TO NKATHAZO ROAD (NEW ROAD-PICK AND DROP), TURN RIGHT THEN IMMEDIATE LEFT TO ITHENDELE DRIVE (PICK UP AND DROP), THEN LEFT TO NTUZUMA ACCESS (NHLUNGWANE) PICK AND DROP, INTO ITHENDELE DRIVE , JOIN LINDA ROAD (NO PICKING UP AND DROPPING OF PASSENGERS) RIGHT TO BHEJANE ROAD (NO PICKING AND DROPPING) LEFT TO LINDA NZAMA ROAD , INTO KWAMASHU TAXI RANK AND RETURN TO NTUZUMA ON THE SAME ROUTE.

12.13 5. NTUZUMA TO UMHLANGA ROCKS

FROM NTUZUMA TAXI RANK TO IHOBHE ROAD LEFT TO MBALANE ROAD (PICK UP PASSENGERS), LEFT TO IBHUCE DRIVE PICK AND DROP, RIGHT TO INGCEBO DRIVE PICK AND DROP, RIGHT TO MTHELEKISI (PICK AND DROP), RIGHT TO MADAMFANA (PICK AND DROP), RIGHT TO IBHUCE DRIVE (PICK AND DROP), LEFT TO INGCEBO DRIVE (PICK AND DROP), RIGHT TO NDIYAZANA (PICK AND DROP), LEFT TO INGCÉBO DRIVE (PICK UP PASSENGERS), RIGHT TO INTSISHO PASS NTUZUMA POLICE STATION LEFT TO UNNAMED ROAD RIGHT TO IBHUCE (PICK UP PASSENGERS) RIGHT TO XAMU (PICK UP), LEFT TO IHOBHE PICK AND DROP PASSENGERS), LEFT TO ITHENDELE DRIVE (PICK AND DROP) AND TURN TO ENGEN GARAGE WITH ITHENDELE DRIVE (PICK UP PASSENGERS) LEFT TO IVONDWE (PICK AND DROP), RIGHT TO BUHLE BODWA WALK (PÌCK AND DROP), RETUŔN WITH BUHLE BODWA WALK (PICK AND DROP) LEFT TO IVONDWE (PICK AND DROP), LEFT TO ITHENDELE DRIVE (PICK AND DROP) LEFT TO BHEKUZULU DRIVE (PICK AND DROP), RETURN AND WHEN REACHING SANDLWANA DRIVE, LEFT TO ITHENDELE DRIVE (PICK AND DROP) PASS NTUZUMA TAXI RANK, LEFT TO KING DINUZULU DRIVE (PICK AND DROP), AND TURN BACK TO SINAMUVA DRIVE (PICK AND DROP), RETURN TO KING DINUZULU DRIVE (PICK AND DROP), LEFT TO XOLANI NGCOBO WALK (PICK AND DROP) RIGHT TO SIQUBUQUBU ROAD (PICK AND DROP), RIGHT TO UNNAMED ROAD (PICK AND DROP), RIGHT TO NKATHAZO ROAD (NEW ROAD- PICK AND DROP), TURN RIGHT THEN IMMEDIATE LEFT TO ITHENDELE DRIVE (PICK UP AND DROP), THEN LEFT TO NTUZUMA ACCESS (NHLUNGWANE) PICK AND DROP, RIGHT TO M25 , LEFT TO M2 , LEFT TO M41, RIGHT WITH M41 AND OFF RAMP TO M12, LEFT WITH M12 , INTO TRAFFIC CIRCLE, RIGHT TO UMHLANGA ROCKS DRIVE LEFT TO TANAGER WAY INTO UMHLANGA TAXI RANK AND RETURN TO NTUZUMA ON THE SAME ROUTE.

RETURN 2

FROM UMHLANGA TAXI RANK RIGHT TO CHATWEL , RIGHT TO UMHLANGA ROCKS DRIVE , BECOMES LIGHTHOUSE STREET , LEFT TO M12 , RIGHT TO M41 , INTO N2 , OFF RAMP, RIGHT TO M25.



LGKZNG27-2018-OCT

REGION: ALL

12.14 5. NTUZUMA TO VERULAM.

FROM NTUZUMA TAXI RANK TO IHOBHE ROAD LEFT TO MBALANE ROAD (PICK UP PASSENGERS), LEFT TO IBHUCE DRIVE PICK AND DROP, RIGHT TO INGCEBO DRIVE PICK AND DROP, RIGHT TO MTHELEKISI (PICK AND DROP), RIGHT TO MADAMFANA (PICK AND DROP), RIGHT TO IBHUCE DRIVE (PICK AND DROP), LEFT TO ÍNGCEBO DRIVE (PICK ANDDROP), RIGHT TÓ NDIYAZANA (PICK AND DROP), LEFT TO INGCÉBO DRIVE (PICK UP PASSENGERS), RIGHT TO INTSISHO PASS NTUZUMA POLICE STATION LEFT TO UNNAMED ROAD RIGHT TO IBHUCE (PICK UP PASSENGERS) RIGHT TO XAMU (PICK UP), LEFT TO IHOBHE PICK AND DROP PASSENGERS), LEFT TO ITHENDELE DRIVE (PICK AND DROP) AND TURN BACK TO ENGEN GARAGE WITH ITHENDELE DRIVE (PICK UP PASSENGERS) LEFT TO IVONDWE (PICK AND DROP), RIGHT TO BUHLE BODWA WALK (PICK AND DROP), RETURN WITH BUHLE BODWA WALK (PICK AND DROP) LEFT TO IVONDWE (PICK AND DROP) LEFT TO ITHENDELE DRIVE (PICK AND DROP) LEFT TO BHEKUZULU DRIVE (PICK AND DROP), RETURN AND WHEN REACHING SANDLWANA DRIVE, LEFT TO ITHENDELE DRIVE (PICK AND DROP) PASS NTUZURNATAXI RANK, LEFT TO KING DINUZULU DRIVE (PICK AND DROP) AND TURN TO SINAMUVA DRIVE (PICK AND DROP), RETURN TO KING DINUZULU DRIVE (PICK AND DROP), LEFT TO XOLANI NGCOBO WALK (PICK AND DROP) RIGHT TO SIQUBUQUBU ROÀD (PICK AND DROP), RIGHT TO UNNAMED ROAD (PICK AND DROP), RIGHT TO NKATHAZO ROAD (NÈW ROAD-PICK ANDDROP), TURN RIGHT THEN IMMEDIATE LEFT TO ITHENDELE DRIVE (PICK UP AND DROP), THEN LEFT TO NTUZUMA ACCESS (NHLUNGWANE) PICK AND DROP, RIGHT TO M25 OFF RAMP AND TURN TO R102 (MT. EDGE COME) PASS OTTAWA (DROP OFF ONLY), LEFT TO M27 INTO IRELAND STREET TO IRELAND STREET TAXI RANK AND RETURN ON THE SAME IROUTE

12.15 7. NTUZUMA TO PINETOWN

FROM NTUZUMA TAXI RANK TO IHOBHE ROAD LEFT TO MBALANE ROAD (PICK UP PASSENGERS), LEFT TO IBHUCE DRIVE PICK AND DROP, RIGHT TO INGCEBO DRIVE PICK AND DROP, RIGHT TO MTHELEKISI (PICK AND DROP), RIGHT TO MADAMFANA (PICK AND DROP), RIGHT TO IBHUCE DRIVE (PICK AND DROP), LEFT TO INGCEBO DRIVE (PICK AND DROP), RIGHT TO NDIYAZANA (PICK AND DROP),LEFT TO INGCÉBO DRIVE (PICK UP PASSENGERS), RIGHT TO INTSISHO PASS NTUZUMA POLICE STATION LEFT TO UNNAMED ROAD RIGHT TO IBHUCE (PICK UP PASSENGERS)RIGHT TO XAMU (PICK UP), LEFT TO IHOBHE (PICK AND DROP PASSENGERS), LEFT TO ITHENDELE DRIVE (PICK AND DROP) AND TURN TO ENGEN GARAGE WITH ITHENDELE DRIVÉ (PICK UP PASSENGERS) LEFT TO IVONDWE (PICK AND DROP) ,RIGHT TO BUHLE BODWA WALK (PÌCK AND DROP), RETURN WITH BUHLE BODWA WALK (PICK AND DROP) LEFT TO IVONDWE (PICK AND DROP) LEFT TO ITHENDELE DRIVE (PICK AND DROP) LEFT TO BHEKUZULU DRIVE (PICK AND DROP), RETURN AND WHEN REACHING SANDLWANA DRIVE, LEFT TO ITHENDELE DRIVE (PICK AND DROP) PASS NTUZUMA TAXI RANK, LEFT TO KING DINUZULU DRIVE (PICK AND DROP) AND TURN TO SINAMUVA DRIVE (PICK AND DROP), RETURN TO KING DINUZULU DRIVE (PICK AND DROP), LEFT TO XOLANI NGCOBO WALK (PICK AND DROP) RIGHT TO SIQUBUQUBU ROAD (PICK AND DROP), RIGHT TO UNNAMED ROAD (PICK AND DROP), RIGHT TO NKATHAZO ROAD (NEW ROAD-PICK AND DROP), TURN RIGHT THEN IMMEDIATE LEFT TO ITHENDELE DRIVE (PICK UP AND DROP),THEN LEFT TO NTUZUMA ACCESS (NHLUNGWANE) PICK AND DROP, RIGHT TO M25 RIGHT TO N2, OFF RAMP TO M19 , INTO ST. JOHNS AVENUE RIGHT TO JOSIAH GUMEDE ROAD LEFT TO MOODIE STREET , RIGHT TO HILL STREET , INTO HILL STREET TAXI RANK AND RETURN ON THE SAME ROUTE.

RETURN

FROM HILL STREET TAXI RANK, LEFT TO MOODIE STREET, RIGHT TO JOSIAH GUMEDE STREET, LEFT TO BERMS ROAD, RIGHT TO M19, OFF RAMP TO N2, OFF RAMP TO M25, LEFT TO NTUZUMA ACCESS, PICK AND DROP, RIGHT TO ITHENDELE DRIVE, PICK AND DROP PASS NKATHAZO ROAD, PICK AND DROP AROUND NTUZUMA UNITS UNTLL REACHING NTUZUMA TAXI RANK.



LGKZNG27-2018-OCT

REGION: ALL

Application Number: APP0104216

3) Applicant: NM SIBISI ID NO. 6805110695083

Association: MASIHAMBISANE BARA BUFFALO FLATS

5) Existing Licence Holder: GO SIBISI

ID NO. 5306115476083

2) Gazette Number: LGKZNG27-2018-OCT

4) Applicant Address: P.O BOX 184 WASBANK 2920

6) **Existing Licence Holder Address:**

P.O BOX 184 WASBANK 2920

Type of application: DECEASED TRANSFER AND NEW 8)

OPERATING LICENCE Vehicle Type: MINIBUS LGKZN0103000095

11) Region: AMAJUBA

1 X 15 (SEATED) + 0 (STANDING) 10)

Operating Licence Number:

- FROM MDAKANE TAXI RANK JOIN ROAD P272, ANNADALE MINE, ROOI POINT FARM, SHARPSTONE 12.1 LAKE, KALVLAKTE, MBABANE, EMOYENI, NTENDEKA, HAALBOOM, JOIN P296 NINE MILES JOIN P283, CAVAN FARM, KWAMATHUKUZA JOIN N11 VIA EMMASOTSHENI ENTER ALLEN ST, TURN LEFT KIRKLAND STREET, TURN RIGHT VOORTREKKER ST, TURN LEFT TERMINUS ST ENTER APPROVED NEWCASTLE TAXI RANK AND RETURN.
- FROM NEWCASTLE TAXI RANK PROCEED ACROOS TERMINUS STREET INTO VOORTREKKER STREET, TURN LEFT AT KIRKLAND STREET, TURN RIGHT AT ALLEN STREET PROCEED STRAIGHT VIA ARBOR 12.2 PARK SURBURB, TURN LEFT N11 ROAD PROCEED STRAIGHT TURN RIGHT TO P483 ROAD, VIA BLAAUBOSCH OSIZWENI TO UTRECHT, TURN RIGHT AT UTRECHT ROAD INTERSECTION ENTER R34 ROAD PROCEED STRAIGHT, TURN LEFT AT BLOODRIVER ENTER R33 ROAD AND CROSS ROADS STRAIGHT VIA STILWATER BP GARAGE ON ROAD TO VRYHEID, TURN RIGHT ACROSS ROADS BEFORE ENTERING VRYHEID PROCEED ON R34 ROAD VIA VRYHEID. PROCEED STRAIGHT VIA ULUNDI, VIA MELMOTH, TURN LEFT AT ENKWALINI NDUNDULU AREA. PROCEED STRAIGHT ON R34 ENTER EMPANGENI TAXI RANK. RETURN SAME ROUTE TO NEWCASTLE.
- 12.3 FROM NEWCASTLE APPROVED TAXI RANK PROCEED ACROSS TERMINUS STREET. ENTER VOORTREKKER STREET, TURN LEFT TO KIRKLAND STREET, TURN RIGHT ENTER ALLEN STREET TURN LEFT TO N11, TURN LEFT TO HELPMEKKAR ROAD, TURN RIGHT TO PETERS ROAD THROUGH INDUSTRIAL, TURN RIGHT TO PETERS ROAD TURN RIGHT TO COLENSO ROAD, ROAD TURN RIGHT TO N3, TURN LEFT TO EAST STREET ENTER PIETERMARITZBURG APPROVED TAXI RANK. RETURN WITH THE SAME ROUTE TO NEWCASTLE.
- 12.4 MDAKANE TO NEWCASTLE.

FROM MDAKANE APPROVED TAXI RANK JOIN P38 ROAD PICK AND DROP KILKEEL, MFUNDWENI, FAIBREEZE JOIN P296 JOKIS, SPRINGBOK, NAAS FARM, KWARAMLAN, MAFAHLAWANE, UBUHLEBOMZINYATHI, TOP RANK P296, 42 COMPLEX OFFLOADING AND LOADING AT ALL POINTS, NINE MILES JOIN P483, CAVAN FARM PICK AND DROP PROCEED TO KWAMATHUKUZA TURN RIGHT ASIPHEPHE DRIVE. ENTER INDUSTRIAL AREA PASS N11 JOIN ALBERT STREET, TURN LEFT KIRKLAND STREET, TURN RIGHT VOORTREKKER ST, TURN LEFT TERMINUS ST ENTER TAXI RANK AND RETURN TO SUTHERLAND ST, TURN LEFT YORK ST OR HOSPITAL ST AND TURN RIGHT ALLEN STREET. RESCTRICTIONS? NO RESTRICTION TO AND FROM.

12.5 NEWCASTLE TO DURBAN.

> FROM NEWCASTLE APPROVED TAXI RANK, PROCEED ACROSS TERMINUS ST, TURN RIGHT AT VOORTREKKER STREET, TURN LEFT TO KIRKLAND STREET, TURN RIGHT ENTER ALLEN STREET PROCEED STRAIGHT, TURN RIGHT TO N11, TURN LEFT TO HELPMEKKAR, TURN RIGHT TO PETERS ROAD, TURN RIGHT COLENSO ROAD, TURN LEFT TO R103, TURN LEFT TO N3, PROCEED TO MOOIRIVER TOLLGATE, MARIANHILL TOLLGATE, VIA PINETOWN. TURN LEFT TO ALICE STREET TURN LEFT TO ALBERT ROAD, UMNGENI ROAD AND OSBORN ROAD. RETURN WITH THE SAME ROUTE TO NEWCASTLE.



LGKZNG27-2018-OCT

REGION: ALL

12.6 NEWCSATLE TO PONGOLA.

FROM NEWCASTLE TAXI RANK PROCEED STRAIGHT ACROSS TERMINUS STREET INTO VOORTREKKER STREET, TURN LEFT AT KIRKLAND STREET TURN RIGHT AT ALLEN STREET (MAIN STREET) PROCEED STRAIGHT VIA ARBOR PARK SURBURB, TURN LEFT ENTER N11 ROAD, PROCEED STRAIGHT TURN RIGHT INTO R483 VIA OSIZWENI TO UTRECH, TURN RIGHT UTRECHT ROAD INTERSECTION ENTER R34 ROAD PROCEED STRAIGHT, TURN LEFT AT BLOODRIVER ROAD INTERSECTION ENTER R33 AND R34 PROCEED STRAIGHT VIA STILWATER BP GARAGE, TURN RIGHT AT CROSS-ROAD BEFORE REACHING VRYHEID PROCEED ON R34 VIA BHEKUZULU TOWNSHIP ENTER R69 ROAD, LOUWSBURG, TURN LEFT AT ROAD INTERSECTION ENTER R66 ROAD VIA MAGUDU, TURN LEFT ENTER N2 ROAD PROCEED STRAIGHT ENTER PONGOLA TAXI RANK, RETURN SAME ROUTE TO NEWCASTLE.

12.7 NEWCASTLE TO LADYSMITH.

FROM NEWCASTLE APPROVED TAXI RANK PROCEED ACROSS TERMINUS STREET ENTER VOORTREKKER STREET, TURN LEFT AT KIRKLAND STREET, TURN RIGHT ENTER ALLEN STREET TURN RIGHT TO N11 JOIN CRAWCHAW STREET, TURN LEFT ENTERLADYSMITH APPROVED TAXI RANK RETURN WITH THE SAME ROUTE TO NEWCASTLE.

12.8 OSIZWENI TO KWA-MDAKANE.

FROM OSIZWENI (TOP - RANK) P296 ROAD PASS UBUHLEBOMZINYATHI,MAFAHLAWANE,KWARMLAN,NAAS FARM,SPRINGBOK,JKIS JOIN P38 ROAD FAIRBREEZE,MFUNDWENI,KILKEEL TO APPROVED MDAKANE TAXI RANK.DIRECT AND RETURN.

12.9 MDAKANE TO NEWCASTLE.

FROM MDAKANE APPROVED TAXI RANK JOIN P38 ROAD PICK AND DROP KILKEEL, MFUNDWENI, FAIBREEZE JOIN P296 JOKIS, SPRINGBOK, NAAS FARM, KWARAMLAN, MAFAHLAWANE, UBUHLEBOMZINYATHI, TOP RANK P296, 42 COMPLEX OFFLOADING AND LOADING AT ALL POINTS, NINE MILES JOIN P483, CAVAN FARM PICK AND DROP PROCEED TO KWAMATHUKUZA TURN RIGHT ASIPHEPHE DRIVE. ENTER INDUSTRIAL AREA PASS N11 JOIN ALBERT STREET, TURN LEFT KIRKLAND STREET, TURN RIGHT VOORTREKKER ST, TURN LEFT TERMINUS ST ENTER TAXI RANK AND RETURN TO SUTHERLAND ST, TURN LEFT YORK ST OR HOSPITAL ST AND TURN RIGHT ALLEN STREET. RESTRICTIONS: NO RESTRICTION TO AND FROM.

12.10 MDAKANE TO NEWCASTLE.

FROM MDAKANE APPROVED TAXI RANK JOIN P38 ROAD PICK AND DROP KILKEEL, MFUNDWENI, FAIBREEZE JOIN P296 JOKIS,SPRINGBOK, NAAS FARM, KWARAMLAN, MAFAHLAWANE, UBUHLEBOMZINYATHI, TOP RANK P296, 42 COMPLEX OFFLOADING AND LOADING AT ALL POINTS, NINE MILES JOIN P483, CAVAN FARM PICK AND DROP PROCEED TO KWA MATHUKUZA TURN RIGHT ASIPHEPHE DRIVE. ENTER INDUSTRIAL AREA PASS N11 JOIN ALBERT STREET, TURN LEFT KIRKLAND STREET, TURN RIGHT VOORTREKKER ST, TURN LEFT TERMINUS ST ENTER TAXI RANK AND RETURN TO SUTHERLAND ST, TURN LEFT YORK ST OR HOSPITAL ST AND TURN RIGHT ALLEN STREET. RESCTRICTIONS? NO RESTRICTION TO AND FROM.

12.11 MDAKANE TO NEWCASTLE.

FROM MDAKANE TAXI RANK JOIN ROAD P272, ANNADALE MINE, ROOI POINT FARM, SHARPSTONE LAKE, KALVLAKTE, MBABANE, EMOYENI, NTENDEKA, HAALBOOM, JOIN P296 NINE MILES JOIN P283, CAVAN FARM, KWAMATHUKUZA JOIN N11 VIA EMMASOTSHENI ENTER ALLEN ST, TURN LEFT KIRKLAND STREET, TURN RIGHT VOORTREKKER ST, TURN LEFT TERMINUS ST ENTER APPROVED NEWCASTLE TAXI RANK AND RETURN.
RESTRICTION NO RESTRICTION TO AND FROM. OFFLOADING AND LOADING AT ALL POINTS.

3)



GAZETTE

LGKZNG27-2018-OCT

REGION: ALL

1) Application Number: APP0104218

Applicant: BPG ZULU ID NO. 6404010591087

ID NO. NOT APPLICABLE

Association: NYANDEZULU TAXI ASSOCIATION

5) Existing Licence Holder: NOT APPLICABLE

7) Type of application: NEW OPERATING LICENCE

9) Vehicle Type: MINIBUS11) Region: UGU-OGWINI

2) Gazette Number: LGKZNG27-2018-OCT

4) Applicant Address: P O BOX 40825 IZOTSHA KWA-ZULU NATAL 4242

Existing Licence Holder Address:

NOT APPLICABLE

8) Operating Licence Number: NOTAVAILABLE

10) 1 X 15 (SEATED) + 0 (STANDING)

12.1 NYANDEZULU TAXI RANK, MBUTHWENI, SHABENI, THINGWANA RIVER, DAFELENI STORE ROAD A442, MAPHUMULO, NKOMO, DLANGENI ESIKHALENI, NDUMENI FARM TURN OFF DIP TANK, WESELI, BHULUNGA, THAFENI KWAHLONGWA, BHEQU, BRIDGE, INSINGIZI SCHOOL D1055 BACK TO P55 PROCEED TO PORT SHEPSTONE USING PARAGRAPH 01 DIRECT AND RETURN NYANDEZULU P55 PROCEED TO PORT SHEPSTONE TURN RIGHT TO KWAMAMTOLO STORE ROAD A2408, SHIBE TO MASELE, MBELE MKHIZE, MATOTO TURN AROUND PROCEED AND JOIN P55 TO PORT SHEPSTONE TAXI RANK.

12.2 ESIGQOKWENI CRÈCHE, MACHI, TURN RIGHT INTO P55 INYANDEZULU KWANTAKA, BOMELA CHURCH, FAITH MISSION, KWATATA, NQOKO BOTTLE STORE, MDLUNGWANA, SANGWENI, RANK, BETINIA, SPORT GROUND, KLUSNER FARM SETTLEMENT STORE, TURN LEFT IZOTSHA ROBOTS, ZEST, APOSTOLIDEN, MEMEZI, NORWEGIAN CHURCH, KZT JOIN N2 MARBURG AND TURN RIGHT INTO MANDELA DRIVE, BATES, PORT SHEPSTONE TAXI RANK DIRECT AND RETURN.

12.3 FROM ESIGQOKWENI CRÈCHE MACHU TURN RIGHT INTO P55 INYANDEZULU KWANTAKA, BOMELA CHURCH, FAITH MISSION, KWATATA, NQOKO BOTTLE STORE, MDLUNGWANA, SANGWENI RANK, BETINA SPORT GROUND, KLUSNER FARM SETTLEMENT STORE, GO THROUGH IZOTSHA ROBOTS, KWAFOSI, SOUTH COAST MALL, JOIN R620. SHELLY BEACH BUS STOP, UNION MOTORS, ST MITCHEL, UVONGO BUS STOP, DOUGLAS MITCHEL, BIRD PARK DROP OFF, FEDERATED TIMBERS, MANABA, LUCKY LOMATI, MIDAS, TURN LEFT AT ROBOT INTO MARINE DRIVE, MARGATE HOTEL, MARGATE SANDS, TURN RIGHT INTO UPLAND ROAD AND TURN RIGHT INTO ERASMUS ROAD, SAPS, AND TURN LEFT INTO R620 TO MARGATE TAXI RANK DIRECT AND RETURN USING THE SAME ROUTE.

12.4 FROM SANGWENI TAXI RANK TURN LEFT TO ROAD D1014, MZOTHO PICK UP, ZULU GUMBI, MTOLO PICK UP, NKOSI NDWALANE, IZOTSHA RIVER BOUNDARY TURN AROUND TO P55 TOWARDS, MARGATE DIRECT AND RETURN.

FROM OHLANGENI (BOUNDARIES), EZIMANGWENI, MAVUNDLA SCHOOL TURN SHELEMBE FLUSNERS FARM, STAND PIPE, MSIKABA A2410, SANGWENI TAXI RANK, BETHANI SPORT GROUND, BUYANI, CROSS ROBOTS P55, FOSI, SHELLY BEACH BUS STOP, TURN RIGHT AND JOIN R620. PICK & PAY, UNION MOTORS, ST MIKES DROP OFF R620, UVONGO BUS STOP, DOUGLAS MITCHEL BIRD PARK DROP OFF, FEDERATED TIMBERS, MANABA, LUCKYS LOMAN, MIDAS, INTO MARINE DRIVE, ROAD, INTO R620, TO MARGATE TAXI.



LGKZNG27-2018-OCT

REGION: ALL

12.6 GUGULETHU TO PORTSHEPSTONE.

1. GUGULETHU D916, OKHALWENI, MADLALA, RAILWAY TRACKING, TURN RIGHT TO P55 NORTON FARM. NYANDEZULU RANK, KWANTAKA, BOMELA CHURCH, FAITH CHURCH, KWATATA, NQOKO BOTTLE STORE, MDLUNGWANA, SANGWENI RANK, BETENIA, SPORT GROUND, FLUSNER FARM SETTLEMENT STORE, TURN LEFT IZOTSHA ROBOTS, ZEST, APOSTODEN, MEMEZI, NORWEGIAN CHURCH, KZT, JOIN N2 MARBURG AND TURN RIGHT MANDELA DRIVE GATES, PORT NATAL, TAJ HOTEL, TURN LEFT ROBOTS AND RIGHT INTO PORT SHEPSTONE RANK DIRECT AND RETURN.

(THESE ARE PICKING AND DROPPINGS).

ALTERNATIVE 1.

GUGULETHU D916 OKHALWENI, MADLALA, RAILWAY TRACKING, TURN LEFT ON P55 PADDOCK ROAD, TURN LEFT AT PLANGWENI, MATHANGE, MADLALA, MANSFIELD FARM, LAYNETTE ROAD, D178 MCHUNU STORE, MBUMBAZI, TURN OFF NORTON FARM, NYANDEZULU TAXI RANK, PROCEED WITH PICKUPS AND DROPS ON PARAGRAPH 01 TURN LEFT AT ROBOT TO RIDER STREET TO PORT SHEPSTONE TAXI RANK DIRECT AND RETURN.

ALTERNATIVE 2.

GUGULETHU D916 OKHALWENI SPORT GROUNDS, COMMUNITY HALL ESIKHALENI, MZINDLE, KWA MAFU, NO1. THINGWANA BRIDGE, MADWALENI, MZINDLE, KWA MAFU, NO. 1 THINGWANA BRIDGE, MADWALENI, KWAMAFU NO.2, RAILWAY TRACKING TURN RIGHT P55 USING ROUTE STATE ON PARAGRAPH 02.

ALTERNATIVE 3.

GUGULETHU D916 OKHALWENI, MADLALA, NSANGWINI, MADLALA TURN RIGHT TO P55 NYANDEZULU, KWANTAKA, BOMELA, KWATATA, ASSEMBLIES OF GOD, SANGWENI, BUYANI, CROSS IZOTSHA ROBOTS P55, FOSI, TURN LEFT MYOLA, DRIVE INN, MC DONALD FARM, NASH GARAGE, BOBOYI RIVER, OSLO BEACH 01, OLSO BEACH 02, DAWN VIEW, SHIP WRECK, HOSPITAL, CORNER STREET, MCARTHUR STREET REYNOLD STREET, DENNIS SHEPSTONE STREET, QUARRY ROAD CROSS ROBOT AT NELSON MANDELA DRIVE INTO RIDER STREET INTO PORT SHEPSTONE TAXI RANK DIRECT AND RETURN.



LGKZNG27-2018-OCT

REGION: ALL

1) **Application Number: APP0104219**

3) Applicant: BPG ZULU ID NO. 6404010591087

Association: NYANDEZULU TAXI ASSOCIATION

5) Existing Licence Holder: NOT APPLICABLE ID NO. NOT APPLICABLE

7) Type of application: NEW OPERATING LICENCE

9) Vehicle Type: MINIBUS 11) Region: UGU-OGWINI

Gazette Number: LGKZNG27-2018-OCT 2)

4) Applicant Address: P O BOX 40525 **IZOTSHA KWA-ZULU NATAL** 4242

Existing Licence Holder Address:

NOT APPLICABLE

8) **Operating Licence Number: NOTAVAILABLE**

10) 1 X 15 (SEATED) + 0 (STANDING)

12.1 NYANDEZULU TAXI RANK, MBUTHWENI, SHABENI, THINGWANA RIVER, DAFELENI STORE ROAD A442, MAPHUMULO, NKOMO, DLANGENI ESIKHALENI, NDUMENI FARM TURN OFF DIP TANK, WESELI, BHULUNGA, THAFENI KWAHLONGWA, BHEQU, BRIDGE, INSINGIZI SCHOOL D1055 BACK TO P55 PROCEED TO PORT SHEPSTONE USING PARAGRAPH 01 DIRECT AND RETURN NYANDEZULU P55 PROCEED TO PORT SHEPSTONE TURN RIGHT TO KWAMAMTOLO STORE ROAD A2408, SHIBE TO MASELE, MBELE MKHIZE, MATOTO TURN AROUND PROCEED AND JOIN P55 TO PORT SHEPSTONE TAXI RANK

12.2 ESIGQOKWENI CRÈCHE, MACHI, TURN RIGHT INTO P55 INYANDEZULU KWANTAKA, BOMELA CHURCH, FAITH MISSION, KWATATA, NOOKO BOTTLE STORE, MDLUNGWANA, SANGWENI, RANK, BETINIA, SPORT GROUND, KLUSNER FARM SETTLEMENT STORE, TURN LEFT IZOTSHA ROBOTS, ZEST, APOSTOLIDEN, MEMEZI, NORWEGIAN CHURCH, KZT JOIN N2 MARBURG AND TURN RIGHT INTO MANDELA DRIVE, BATES, PORT SHEPSTONE TAXI RANK DIRECT AND RETURN.

12.3 FROM ESIGQOKWENI CRÈCHE MACHU TURN RIGHT INTO P55 INYANDEZULU KWANTAKA. BOMELA CHURCH, FAITH MISSION, KWATATA, NQOKO BOTTLE STORE, MDLUNGWANA, SANGWENI RANK, BETINA SPORT GROUND, KLUSNER FARM SETTLEMENT STORE, GO THROUGH IZOTSHA ROBOTS, KWAFOSI, SOUTH COAST MALL, JOIN R620. SHELLY BEACH BUS STOP, UNION MOTORS, ST MITCHEL, UVONGO BUS STOP, DOUGLAS MITCHEL, BIRD PARK DROP OFF, FEDERATED TIMBERS, MANABA, LUCKY LOMATI, MIDAS, TURN LEFT AT ROBOT INTO MARINE DRIVE, MARGATE HOTEL, MARGATE SANDS, TURN RIGHT INTO UPLAND ROAD AND TURN RIGHT INTO ERASMUS ROAD, SAPS, AND TURN LEFT INTO R620 TO MARGATE TAXI RANK DIRECT AND RETURN USING THE SAME ROUTE

12.4 FROM SANGWENI TAXI RANK TURN LEFT TO ROAD D1014, MZOTHO PICK UP, ZULU GUMBI, MTOLO PICK UP, NKOSI NDWALANE, IZOTSHA RIVER BOUNDARY TURN AROUND TO P55 TOWARDS, MARGATE DIRECT AND RETURN.

FROM OHLANGENI (BOUNDARIES), EZIMANGWENI, MAVUNDLA SCHOOL TURN SHELEMBE FLUSNERS 12.5 FARM, STAND PIPE, MSIKABA A2410, SANGWENI TAXI RANK, BETHANI SPORT GROUND, BUYANI, CROSS ROBOTS P55, FOSI, SHELLY BEACH BUS STOP, TURN RIGHT AND JOIN R620. PICK & PAY UNION MOTORS, ST MIKES DROP OFF R620, UVONGO BUS STOP, DOUGLAS MITCHEL BIRD PARK DROP OFF, FEDERATED TIMBERS, MANABA, LUCKYS LOMAN, MIDAS, INTO MARINE DRIVE, ROAD, INTO R620, TO MARGATE TAXI.



LGKZNG27-2018-OCT

REGION: ALL

12.6 GUGULETHU TO PORTSHEPSTONE.

1. GUGULETHU D916, OKHALWENI, MADLALA, RAILWAY TRACKING, TURN RIGHT TO P55 NORTON FARM. NYANDEZULU RANK, KWANTAKA, BOMELA CHURCH, FAITH CHURCH, KWATATA, NQOKO BOTTLE STORE, MDLUNGWANA, SANGWENI RANK, BETENIA, SPORT GROUND, FLUSNER FARM SETTLEMENT STORE, TURN LEFT IZOTSHA ROBOTS, ZEST, APOSTODEN, MEMEZI, NORWEGIAN CHURCH, KZT, JOIN N2 MARBURG AND TURN RIGHT MANDELA DRIVE GATES, PORT NATAL, TAJ HOTEL, TURN LEFT ROBOTS AND RIGHT INTO PORT SHEPSTONE RANK DIRECT AND RETURN.

(THESE ARE PICKING AND DROPPINGS).

ALTERNATIVE 1.

GUGULETHU D916 OKHALWENI, MADLALA, RAILWAY TRACKING, TURN LEFT ON P55 PADDOCK ROAD, TURN LEFT AT PLANGWENI, MATHANGE, MADLALA, MANSFIELD FARM, LAYNETTE ROAD, D178 MCHUNU STORE, MBUMBAZI, TURN OFF NORTON FARM, NYANDEZULU TAXI RANK, PROCEED WITH PICKUPS AND DROPS ON PARAGRAPH 01 TURN LEFT AT ROBOT TO RIDER STREET TO PORT SHEPSTONE TAXI RANK DIRECT AND RETURN.

ALTERNATIVE 2.

GUGULETHU D916 OKHALWENI SPORT GROUNDS, COMMUNITY HALL ESIKHALENI, MZINDLE, KWA MAFU, NO1. THINGWANA BRIDGE, MADWALENI, MZINDLE, KWA MAFU, NO. 1 THINGWANA BRIDGE, MADWALENI, KWAMAFU NO.2, RAILWAY TRACKING TURN RIGHT P55 USING ROUTE STATE ON PARAGRAPH 02.

ALTERNATIVE 3.

GUGULETHU D916 OKHALWENI, MADLALA, NSANGWINI, MADLALA TURN RIGHT TO P55 NYANDEZULU, KWANTAKA, BOMELA, KWATATA, ASSEMBLIES OF GOD, SANGWENI, BUYANI, CROSS IZOTSHA ROBOTS P55, FOSI, TURN LEFT MYOLA, DRIVE INN, MC DONALD FARM, NASH GARAGE, BOBOYI RIVER, OSLO BEACH 01, OLSO BEACH 02, DAWN VIEW, SHIP WRECK, HOSPITAL, CORNER STREET, MCARTHUR STREET REYNOLD STREET, DENNIS SHEPSTONE STREET, QUARRY ROAD CROSS ROBOT AT NELSON MANDELA DRIVE INTO RIDER STREET INTO PORT SHEPSTONE TAXI RANK DIRECT AND RETURN.

3)



GAZETTE

LGKZNG27-2018-OCT

REGION: ALL

1) Application Number: APP0104225

Applicant: G NAICKER ID NO. 5508155122085

Association: UMZINTO TAXI OWNERS ASSOCIATION

2) Gazette Number: LGKZNG27-2018-OCT

Applicant Address: P O BOX 338 UMZINTO KWAZULU-NATAL KWA-ZULU NATAL

4200

4)

5) Existing Licence Holder: NOT APPLICABLE

ID NO. NOT APPLICABLE

6) Existing Licence Holder Address:

NOT APPLICABLE

7) Type of application: NEW OPERATING LICENCE

8) Operating Licence Number: NOTAVAILABLE

9) Vehicle Type: MINIBUS

10) 1 X 15 (SEATED) + 0 (STANDING)

11) Region: UGU-OGWINI

12.1 UMZINTO TO DURBAN

DEPART FROM UMZINTO TAXI RANK, TURN LEFT INTO UMZINTO OLD MAIN ROAD, TURN LEFT INTO PARK RYNIE – UMZINTO ROAD, TURN LEFT INTO R6129 (PARK RYNIE IXOPO ROAD), TURN LEFT INTO R104, THEN INTO N2 FREEWAY NORTH BOUND, TURN LEFT INTO JOYNER ROAD, TURN RIGHT INTO JEFFELS ROAD, DROP OFF POINT AT THE INTERSECTION OF PROSPECTION ROAD, TURN RIGHT INTO OLD SOUTH COAST ROAD, TURN LEFT INTO PRINCE MCWAYIZENI DRICE, DROP OFF POINT EZIMBUZINI TAXI RANK, PROCEED ALONG PRINCE MCWAYIZENI DRIVE, TURN RIGHT INTO MANGOSUTHU HIGHWAY, DROP OFF POINT AT THE UMLAZI TEHUIS HOTEL ENTRANCE, PROCEED ALONG SOUTH COAST ROAD, DROP OFF POINT AT S.J.SMITH HOSTEL ENTRANCE, PROCEED ALONG THE SOUTH COAST, DROP OFF POINT AT MEREBANK RAILWAY STATION, PROCEED ALONG SOUTH COAST ROAD, THEN TURN LEFT INTO EDWIN SWALES VC DRIVE, PROCEED TO UMBILO ROAD DROP OFF POINT AT KING EDWARD ENTRANCE, PROCEED ALONG UMBILO ROAD THEN TURN RIGHT INTO GALE STREET, TURN LEFT INTO WARWICK AVENUE, TURN RIGHT INTO THE RANK NO 2900-293 AND OFFLOAD PASSENGERS.

(RETURN JOURNEY)

DEPART FROM THE TAXI RANK 290-293 WARWICK AVENUE, DURBAN, TURN LEFT INTO WEST STREET, TURN RIGHT INTO PARK STREET AT THE INTERSECTION WITH SMITH STREET, TURN RIGHT INTO SOUTHERN FREEWAY (M4), LEFT INTO THE N2 SOUTH BOUND, PROCEED STRAIGHT, TURN LEFT INTO THE R100, TURN RIGHT INTO R120, DROP OFF POINT AT THE GJ CROOKES HOSPITAL ENTRANCE, PRO 1. UMZINTO TO DURBAN

(FORWARD JOURNEY)

DEPART FROM UMZINTO TAXI RANK, TURN LEFT INTO UMZINTO OLD MAIN ROAD, TURN LEFT INTO PARK RYNIE – UMZINTO ROAD, TURN LEFT INTO R6129 (PARK RYNIE IXOPO ROAD), TURN LEFT INTO R104, THEN INTO N2 FREEWAY NORTH BOUND, TURN LEFT INTO JOYNER ROAD, TURN RIGHT INTO JEFFELS ROAD, DROP OFF POINT AT THE INTERSECTION OF PROSPECTION ROAD, TURN RIGHT INTO OLD SOUTH COAST ROAD, TURN LEFT INTO PRINCE MCWAYIZENI DRICE, DROP OFF POINT EZIMBUZINI TAXI RANK, PROCEED ALONG PRINCE MCWAYIZENI DRIVE, TURN RIGHT INTO MANGOSUTHU HIGHWAY, DROP OFF POINT AT THE UMLAZI TEHUIS HOTEL ENTRANCE, PROCEED ALONG SOUTH COAST ROAD, DROP OFF POINT AT S.J.SMITH HOSTEL ENTRANCE, PROCEED ALONG THE SOUTH COAST, DROP OFF POINT AT MEREBANK RAILWAY STATION, PROCEED ALONG SOUTH COAST ROAD, THEN TURN LEFT INTO EDWIN SWALES VC DRIVE, PROCEED TO UMBILO ROAD DROP OFF POINT AT KING EDWARD ENTRANCE, PROCEED ALONG UMBILO ROAD THEN TURN RIGHT INTO GALE STREET, TURN LEFT INTO WARWICK AVENUE, TURN RIGHT INTO THE RANK NO 2900-293 AND OFF LOAD PASSENGERS



LGKZNG27-2018-OCT

REGION: ALL

12.2 9. UMZINTO TO PORT SHEPSTONE

FROM UMZINTO TAXI RANK, TURN LEFT INTO OLD MAIN ROAD, TURN LEFT INTO ESPERANZA TO SEZELA ROAD, TURN RIGHT TO (N2) SOUTH BOUNDARY, TURN LEFT INTO R102, DROP OFF ONLY AT HIBBERDENE ALONG R102, DROP OFF ONLY, AT THE INTERSECTION OF R102 PAIRVIEW MISSION UMZUMBE ROAD, DROP OFF ONLY AT THE INTERSECTION OF R102 AND UMZUMBE STATION ROAD, DROP OFF MELVILLE ROAD INTERSECTION AND R102, DROP OFF ONLY AT SOUTH PORT, TURN OFF ALONG R102, DROP OFF ONLY AT THE SEA PARK ALONG R102, TURN RIGHT INTO AKIEN STREET, TURN LEFT INTO NELSON MANDELA DRIVE, TURN RIGHT INTO RYDER ROAD, PROCEED INTO THE RANK, OFFLOAD AND PICK UP.

RETURN JOURNEY.

FROM PORT SHEPSTONE TAXI RANK, INTO RYDER ROAD, TURN LEFT INTO SHEPSTONE STREET, TURN RIGHT INTO REYNOLD STREET, TURN RIGHT INTO COLLEY STREET, TURN LEFT INTO BAZLEY STREET, LEFT AGAIN INTO R102, TURN RIGHT AGAIN IN N2 FREEWAY NORTH BOUNDARY, TURN LEFT INTO ESPERANZA SEZELA RAOD, DROP OF AT BURTON INTERSECTION OF ESPERANZA SEZELA AND R102, DROP OFF AT KWA NYUSWA AT SHABALALA, DROP OFF AT GLIBHENI DROP OFF AT KWAJIJI JUNCTION, TURN RIGHT INTO UMZINTO OLD MAIN ROAD, TURN RIGHT INTO UMZINTO TAXI RANK AND OFF LOAD PASSENGERS.

12.3 UMZINTO TO PORT ST. JOHNS (FORWARD JOURNEY)

DEPART FROM UMZINTO TAXI RANK, TURN LEFT UMZINTO OLD MAIN ROAD, TURN LEFT INTO ESPERANZA SEZELA ROAD, TURN RIGHT INTO N2 FREEWAY SOUTH BOUND, UNTIL END OF FREEWAY, PROCEED ALONG R61, DIRECT TO PORT ST. JOHNS MUNICIPALITY TAXI RANK.

(RETURN JOURNEY)

DEPART FROM PORT ST. JOHNS TAXI RANK, TURN RIGHT INTO R61, PROCEED STRAIGHT UNTIL THE BEGINNING OF N2 FREEWAY NORTH BOUND, AT SOUTH BROOM, PROCEED ALONG THE N2 FREEWAY, TURN LEFT AT THE SEZELA INTERCHANGE, TURN LEFT AGAIN INTO ESPERANZA SEZELA ROAD, OFF LOAD AT BURTON POINT AND OFF LOAD PASSENGERS AT NYUSWA TURN OFF, OFF LOAD AT SHABALALA POINT, OFF LOAD AT GILIBHENI, OFF LOAD PASSENGERS AT NOLOVINI, OFF LOAD PASSENGERS AT MAHLUBI STORE, OFF LOAD PASSENGERS, BENEVA OFF LOAD PASSENGERS AT PULANGWENI, OFF LOAD PASSENGERS AT CHIBINI, OFF LOAD PASSENGERS AT ESPERANZA, OFF LOAD AT ENGEN GARAGE, OFF LOAD AT FNB AND STANDARD BANK, OFF LOAD PASSENGERS AT KISMET STORE, TURN RIGHT AT UMZINTO TAXI RANK, OFF LOAD PASSENGERS.

12.4 UMZINTO TO SCOTTBURGH & RETURN.

DEPART FROM UMZINTO TAXI RANK, TURN LEFT INTO UMZINTO OLD MAIN ROAD, TURN LEFT INTO UMZINTO PARK RYNIE ROAD, DROP OFF AND PICK UP AT UMZINTO SECONDARY SCHOOL POINT, TURN LEFT INTO COURT ROAD DROP OFF AND PICK UP AT OK FOOD MARKET PROCEED AND TURN LEFT INTO R612 DROP OFF AND PICK UP AT UMZINTO PRISON, PROCEED ALONG R612 PICK UP AND DROP OFF AT KWAMELHLOENTOMBI POINT, PROCEED PICK UP AND DROP OFF AT KWA SMITH TURN OFF, PROCEED PICK UP AND DROP OFF AT ELLINGHAM ESTATES TURN OFF, PROCEED ALONG R612, PICK UP AND DROP OFF AT PENNY ROAD (PARK HILL GARAGE) PROCEED ALONG THE SAME ROAD PICK UP AND DROP OFF AT KARIMS LANE, PICK UP AND DROP OFF AT HOME AFFAIRS TURN OFF, DROP OFF AND PICK UP AT CAFÉ ERICA AND TOTAL GARAGE POINT, DROP OFF AND PICK UP AT RAILWAY STATION, DROP OFF AND PICK UP AT CONVENT ROAD TURN OFF, PROCEED ALONG FIRST STREET PARK RYNIE TURN LEFT INTO MAIN STREET, BEACH ROAD, DROP OFF AND PICK AT THE PILLAY MARKET, PROCEED ALONG MAIN STREET AT THE INTERSECTION TURN RIGHT INTO R102 DROP OFF AND PICK UP AT MONTANA POINT, PROCEED ALONG R102 DROP OFF AT SCOTTBURGH MALLTURN OFF, DROP OFF AND PICK UP AT GJ CROOKES HOSPITAL, PROCEED ON THE SAME ROAD INTO SCOTTBURGH TAXI RANK.



LGKZNG27-2018-OCT

REGION: ALL

12.5 UMZINTO TO IFAFA BEACH

FROM UMZINTO TAXI RANK TURN LEFT INTO OLD MAIN ROAD UMZINTO. FROM INTERSECTION TURN LEFT ESPERANZA SEZELA ROAD TURN RIGHT TO R102. DROP OFF OR PICK UP BURTON INTERSECTION, DROP OFF / PICK UP / DROP OFF ON PICK UP KWA MAGWAZA JIJI INTERSECTION AND R102 PROCEED ALONG R102 DROP OFF OR PICK UP KWA MAHLOKOHLOKO COMPOUND, PICK UP OR DROP OFF AT INTERSECTION OF R102 AND P560 ROAD (BAZLEY ROAD) DROP OFF OR PICK UP AT INTERSECTION P560 AND LAGOON DRIVE. TURN RIGHT INTO LAGOON DRIVE DROP OFF OR PICK UP AT INTERSECTION OF WATERWOOD HOLIDAY COTTAGES ENTRANCE DROP OFF BAZLEY BEACH CARAVAN CAMPING RESORT.

RETURN

RETURN ALONG LAGOON DRIVE DROP OFF AND PICK UP WATERWOOD COTTAGES, DROP OFF OR PICK UP P560 LAGOON DRIVE TURN LEFT INTO P560 DROP OFF OR PICK UP AT THE INTERSECTION OF P560 AND R102 (KINGSDALE) TURN LEFT INTO R102 DROP OFF OR PICK UP AT THE BANANA FARM ENTRANCE. RETURN ALONG R102 DROP OFF AND PICK UP AT KWA MAHLOKOHLOKO COMPOUND PROCEED ALONG R102, DROP OFF OR PICK UP KWA BURTON INTERSECTION TURN LEFT TO ESPERANZA SEZELA ROAD DROP OFF AND PICK UP KWA NYUSWA, DROP OFF AND PICK UP AT NDLOVINI, DROP OFF PICK UP KWA JIJI JUNCTION, DROP OFF AND PICK UP KWAHLANTI, DROP OFF AND PICK UP AT BENEVA INTERSECTION, DROP OFF AND PICK UP ECHIBINI, DROP OFF AND PICK UP AT ESPERANZA DRIFT STORE TURN OFF DROP OFF AND PICK UP UMZINTO RAILWAY STATION, DROP OFF AT UMZINTO MOTOR GARAGE AND PICK UP TURN RIGHT TO UMZINTO OLD MAIN ROAD AT FNB DROP OFF AND PICK UP PROCEED ALONG MAIN ROAD PICK UP AND DROP OFF UMZINTO TOWN BOARD PROCEED ALONG MAIN ROAD, DROP OFF AT QUICK FITT OR PICK UP DROP OFF OR PICK UP AT CURRY BAR, DROP OFF OR PICK UP AT CHECKOUT PROCEED ALONG MAIN ROAD TURN RIGHT INTO THE TAXI RANK.

(PICK UP ARE SUBJECT TO CONDITION 3 BELOW)

12.6 UMZINTO TO GHANDINAGER

FROM UMZINTO TAXI RANK, TURN RIGHT INTO UMZINTO OLD MAIN ROAD (P197/1), TURN LEFT INTO UNNAMED ROAD TO RIVERSIDE PARK. DROP OF AND PICK UP AT THE PARKING AREA ALONG THE UNNAMED ROAD AT RIVERSIDE PARK. TURN RIGHT BACK INTO UNNAMED ROAD AND TURN LEFT INTO OLD MAIN ROAD P197/1, DROP OFF AND PICK UP AT TEMPLE ROAD TURN OFF ALONG THE SAME OLD MAIN ROAD, DROP OFF AND PICK UP AT HAZELWOOD STORE PROCEED ALONG OLD MAIN ROAD, TURN RIGHT INTO FLAMINGO ROAD LEADING TO GHANDINAGER TOWNSHIP, DROP OFF AND PICK UP AT THE INTERSECTION OF NIGHTINGALE ROAD, DROP OFF AND PICK UP AT INTERSECTION OF NIGHTINGALE ROAD, DROP OFF AND PICK UP AT INTERSECTION OF FALCON ROAD, TURN RIGHT INTO FALCON ROAD DROP OFF AND PICK UP AT INTERSECTION OF FALCON ROAD, DROP OFF AND PICK UP AT THE INTERSECTION OF NIGHTINGALE AND FALCON ROAD, TURN LEFT INTO NIGHTINGALE ROAD, TURN RIGHT INTO FLAMINGO ROAD, DROP OFF AND PICK AT THE INTERSECTION OF FAMINGO AND P197/1 (UMZINTO OLD MAIN ROAD), TURN LEFT INTO P197/1 DROP OFF AND PICK UP AT HAZELWOOD STORE, DROP OFF AND PICK TEMPLE ROAD PROCEED ALONG OLD MAIN ROAD P197/1 DROP OFF AND PICK UP AT TURN OFF TO RIVERSIDE PARK PROCEED ALONG THE SAME ROAD AND TURN LEFT INTO UMZINTO TAXI RANK AND DROP PASSENGERS.



LGKZNG27-2018-OCT

REGION: ALL

4. UMZINTO TO MALANGENI AREA (FORWARD JOURNEY)

DEPART FROM THE UMZINTO TAXI RANK, TURN LEFT INTO THE UMZINTO OLD MAIN ROAD, DROP OFF AND PICK UP PASSENGERS AT STANDARD AND FIRST NATIONAL BANKS, TURN LEFT INTO ESPERANZA SEZELA ROAD, DROP AND PICK UP PASSENGERS AT UMZINTO STATION, PROCEED ALONG THE SAME ROAD, DROP AND PICK UP PASSENGERS AT ESPERANZA OLD MILL, DROP AND PICK UP PASSENGERS AT DRIFT STORE, PROCEED ALONG THE SAME ROAD, DROP AND PICK UP PASSENGERS AT D13 INTERSECTION (PLANGWENI), PROCEED ALONG THE SAME ROAD, DROP AND PICK UP PASSENGERS AT EZIMANGWENI, DROP OFF AND PICK UP PASSENGERS AT BENEVA INTERSECTION, DROP AND PICK UP PASSENGERS AT AMAHLUBI STORE (KWAHLANTI), DROP OFF AND PICK UP PASSENGERS AT KWAJIJI INTERSECTION, DROP AND PICK UP PASSENGERS AT NDLOVINI, DROP OFF AND PICK UP PASSENGERS AT GLIBENI INTERSECTION, DROP OFF AND PICK UP PASSENGERS AT SHABALALA POINT, PROCEED ALONG THE SAME ROAD, DROP AND PICK UP AT N2 ON RAMP, PROCEED INTO R102 ROAD, DROP OFF AT N2 SEZELA OFF-RAMP, PROCEED ALONG R102, DROP OFF AND PICK UP PASSENGERS AT OLD SEZELA ROAD INTERSECTION, DROP OFF AND PICK UP AT THE D13 ROAD INTERSECTION, TURN LEFT INTO D13. DROP OFF AND PICK UP AT KWASHANGE LOADING ZONE, PROCEED ALONG D13 ROAD, DROP OFF AND PICK UP AT NKOMBO INTERSECTION THEN TURN RIGHT INTO AN UNNAMED ROAD, PROCEED ALONG THE SAME ROAD, DROP OFF AND PICK UP AT KWAMNGOMA TURN RIGHT INTO D13 ROAD. PROCEED ALONG THE SAME ROAD, PICK UP AND DROP OFF AT MHANGAMKHULU SCHOOL. PROCEED ALONG D13 ROAD UNTIL THE INTERSECTION WITH ESPERANZA SEZELA ROAD, CROSS OVER TO THE UNNAMED ROAD. DROP OFF AND PICK UP AT KWATHUSI, DROP OFF AND PICK UP AT MNGQUBUZENI CIRCLE, PROCEED ALONG THE UNNAMED ROAD. DROP OFF AND PICK UP AT KWAMASITHELA, TURN LEFT INTO BENEVA COMPOUND, DROP OFF AND PICK UP AT MAGUNDENYANA, DROP OFF AND PICK UP AT KWAMTHIYANE. PROCEED ALONG THE UNNAMED ROAD UNTIL BENEVA ESPARANZA SEZELA ROAD INTERSECTION, TURN LEFT INTO ESPERANZA SEZELA ROAD, DROP OFF AND PICK UP AT EZIMANGWENI. DROP OFF AND PICK UP AT PLANGWENI AND ESPERANZA SEZELA ROAD INTERSECTION (PLANGWENI), DROP OFF AND PICK UP AT ECHIBINI, DROP OFF AND PICK UP AT DRIFT STORE TURN OFF. PROCEED ALONG THE SAME ROAD, DROP OFF AND PICK UP AT ESPERANZA LD SUGAR MILL, DROPP OFF AND PICK UP AT SOMKHANDI HOSPITAL. DROP OFF AND PICK UP AT UMZINTO STATION, TURN RIGHT INTO UMZINTO OLD MAIN ROAD, DROP OFF AND PICK UP AT STANDARD BANK AND FIRST NATIONAL BANK. DROP OFF AND PICK UP AT KISMET TRADING STORE, DROP OFF AND PICK UP AT CURRY BAR, DROP OFF AD PICK UP AT CHECKOUT. PROCEED ALONG THE SAME ROAD THEN TURN RIGHT INTO UMZINTO TAXI RANK. (PICK UP ARE SUBJECT TO CONDITION 3 BELOW)

12.8 UMZINTO TO KELSO

DEPART FROM UMZINTO TAXI RANK, TURN LEFT UMZINTO OLD MAIN ROAD, TURN LEFT INTO ESPERANZA SEZELA ROAD PROCEED, TURN LEFT INTO D13 ROAD, PROCEED, TURN LEFT INTO R102, DROP OFF AND PICK UP AT SELBOURNE HOTEL GOLF CLUB, DROP AND PICK UP AT UMDONI PARK ENTRANCE, PROCEED AT TEA GARDEN, DROP OFF AND PICK UP AT AIRES NURSERY TURN OFF, PROCEED ALONG R102, DROP OFF AND PICK UP AT KELSO CLINIC SHELTER, PROCEED AND TURN RIGHT INTO KELSO STATION ROAD, DROP OFF AND PICK UP AT THE STATION, PROCEED ALONG THE SAME ROAD AT HAPPY WANDERERS CARAVAN PARK CIRCLE, DROP OFF AND PICK UP PASSENGERS, TURN BACK ALONG STATION ROAD, TURN RIGHT INTO R102, DROP OFF AND PICK UP AT ABRAMS FARM, TURN OFF, PROCEED ALONG R102, DROP OFF AND PICK UP AT ELLINGHAM ESTATE HOLIDAY RESORT, PROCEED, DROP OFF AND PICK UP AT HALFWAY SERVICE STATION, PROCEED RIGHT INTO R612, PROCEED STRAIGHT TO PARK RYNIE STATION, DROP OFF AND PICK UP PASSENGERS

RETURN JOURNEY)

DEPART FROM PARK RYNIE STATION, TURN LEFT INTO R612, DROP OFF AND PICK UP PASSENGERS, AT PARK RYNIE SERVICE STATION, TURN LEFT INTO R102, DROP OFF AND PICK UP PASSENGERS AT ABRAMS FARMS, PROCEED ALONG R102, DROP OFF AND PICK UP PASSENGERS AT KELSO STATION ROAD, TURN OFF PROCEED ALONG R102, DROP OFF AND PICK UP PASSENGERS AT THE CLINIC SHELTER, DROP OFF AND PICK UP PASSENGERS AT PENNINGTON TEA GARDENS, TURN OFF, PROCEED, TURN RIGHT INTO D13 ROAD, DROP OFF AND PICK UP PASSENGERS AT NKOMBO POINT, PROCEED ALONG D13 ROAD, AT INTERSECTION, TURN RIGHT INTO SEZELA ESPERANZA ROAD, TURN RIGHT AGAIN INTO OLD MAIN ROAD UMZINTO AND TURN RIGHT INTO UMZINTO TAXI RANK

CONTINUES ON PAGE 386 - PART 4



KwaZulu-Natal Province KwaZulu-Natal Province Isifundazwe saKwaZulu-Natali

Provincial Gazette • Provinsiale Koerant • Igazethi Yesifundazwe

(Registered at the post office as a newspaper) • (As 'n nuusblad by die poskantoor geregistreer) (Irejistiwee njengephephandaba eposihhovisi)


PIETERMARITZBURG

Vol. 12

1 NOVEMBER 2018 1 NOVEMBER 2018 1 KULWEZI 2018 No. 2016

PART 4 OF 4

We all have the power to prevent AIDS



Prevention is the cure

AIDS HEWUNE

0800 012 322

DEPARTMENT OF HEALTH

N.B. The Government Printing Works will not be held responsible for the quality of "Hard Copies" or "Electronic Files" submitted for publication purposes







LGKZNG27-2018-OCT

REGION: ALL

12.9 UMZINTO TO SHAYAMOYA (FORWARD JOURNEY)

DEPART FROM THE UMZINTO TAXI RANK, TURN LEFT AT THE UMZINTO MAIN ROAD, TURN LEFT INTO TOWN BOARD, PROCEED TO SHAYAMOYA ALONG UMZINTO ROAD, OFF LOAD AT THE TOWNSHIP AND RETURN.

(RETURN JOURNEY)

DEPART FROM SHAYAMOYA TOWNSHIP, PICK UP AT PASSENGERS, TURN LEFT TO TOWN BOARD, OFF LOAD PASSENGERS, TURN RIGHT AND OFF LOAD AT KWIK FIT, OFF LOAD AT KISMET, OFF LOAD AT ADAMS STORE, PROCEED TO UMZINTO AND OFF LOAD AT UMZINTO TAXI RANK AND OFF LOAD PASSENGERS.

12.10 UMZINTO TO LUSIKISIKI.

FORWARD JOURNEY.

DEPART FROM UMZINTO TAXI RANK AND TURN LEFT AT UMZINTO OLD MAIN ROAD, TURN LEFT INTO ESPERANZA SEZELA ROAD, TURN RIGHT INTO N2 FREEWAY SOUTH BOUND UNTIL THE END OF THE FREEWAY AND PROCEED ALONG R61 DIRECT TO LUSIKISIKI MUNICIPALITY TAXI RANK.

RETURN JOURNEY.

DEPART FROM LUSIKISKI TAXI RANK, TURN RIGHT INTO R61 FREEWAY, PROCEED STRAIGHT UNTIL THE BEGINNING OF N2 FREEWAY NORTH BOUND AT SOUTH BROOM, PROCEED ALONG THE N2 FREEWAY, TURN LEFT AT SEZELA INTER CHANGE, TURN LEFT AGAIN INTO ESPERANZA SEZELA ROAD, OFF LOAD PASSENGERS AT EPULANGWENI, OFF LOAD PASSENGERS AT CHIBINI AND OFF LOAD PASSENGERS AT ESPERANZA, OFF LOAD AT ENGINE GARAGE, OFF LOAD KISMET STORE AND OFF LOAD AT CHECKOUT STORE UMZINTO, PASS ROBOTS, TURN RIGHT, OFF LOAD PASSENGERS AT UMZINTO TAXI RANK.

12.11 UMZINTO TO DUMISA.

FORWARD JOURNEY.

FROM UMZINTO TAXI RANK, TURN RIGHT INTO UMZINTO OLD MAIN, TURN LEFT INTO RIVERSIDE PARK, DROP OFF AND PICK UP PASSENGERS AT THE PARKING AREA, PROCEED TO THE UMZINTO OLD MAIN ROAD AND TURN LEFT, ALONG THE MAIN ROAD, DROP OFF AND PICK UP PASSENGERS AT TEMPLE ROAD, DROP OFF AND PICK UP PASSENGERS AT HAZELWOOD STORE, PROCEED ALONG THE OLD MAIN ROAD, TURN LEFT INTO D153 ROAD, PROCEED ALONG THE D153 ROAD, THEN DROP OFF AND PICK UP AT KARIMS, PROCEED ALONG D153 ROAD, DROP OFF AND PICK UP AT OQALWENI, PROCEED ALONG THE D153 ROAD THEN DROP OFF AND PICK UP PASSENGERS AT GODENI, DROP OFF AND PICK UP PASSENGERS AT KWA MAKHANYA, PROCEED ALONG THE SAME D153, DROP OFF AND PICK UP PASSENGERS AT KWA MAKHANYA, PROCEED ALONG THE SAME D153, DROP OFF AND PICK UP AT KWA NGCOBO, PROCEED ON THE SAME ROAD, DROP OFF AND PICK UP AT KWANTOBELA STORE, DROP OFF AND PICK UP PASSENGERS AT KWAMVUBU ESIQIWINI, PROCEED ALONG THE SAME ROAD, DROP AND PICK UP PASSENGERS AT KWADUMISA ERINGINI.

FORWARD JOURNEY.

PICK UP AND DROP OFF PASSENGERS AT KWADUMISA ERINGINI, PROCEED ALONG D153 ROAD, PICK UP AND DROP AT KWAMBULU ESIQIWINI, PROCEED ALONG THE SAME ROAD, PICK UP AND DROP OFF PASSENGERS AT KWANTOBELA STORE PROCEED, PICK UP AND DROP OFF PASSENGERS AT KWANGCOBO STORE, PROCEED ALONG THE SAME ROAD, PICK UP AND DROP OFF PASSENGERS AT EDIPHWINI RANK, PROCEED ALONG THE SAME ROAD, PICK UP AND DROP OFF PASSENGERS AT KWAMAKHANYA, PROCEED PICK UP AND DROP OFF PASSENGERS AT KWAMALUNGISA, PROCEED PICK UP AND DROP OFF AT OQALWENI, PROCEED AND PICK PASSENGERS AT KARIMS, PROCEED ALONG THE SAME ROAD (D153), TURN RIGHT INTO UMZINTO OLD MAIN ROAD, PICK UP AND DROP OFF PASSENGERS AT HAZELWOOD STORE, PROCEED ALONG THE SAME ROAD, PICK UP AND DROP OFF PASSENGERS AT TEMPLE ROAD, PROCEED ALONG THE OLD MAIN ROAD, TURN RIGHT INTO RIVERSIDE PARK PARKING AREA, DROP OFF AND PICK UP PASSENGERS AND RETURN INTO UMZINTO OLD MAIN ROAD, TURN LEFT INTO UMZINTO TAXI RANK.



LGKZNG27-2018-OCT

REGION: ALL

12.12 UMZINTO TO BHIZANA AND RETURN:

DEPART FROM UMZINTO TAXI RANK, TURN LEFT AT UMZINTO OLD MAIN ROAD, TURN LEFT ESPERANZA SEZELA ROAD AND TURN RIGHT INTO FREEWAY SOUTHBOUND UNTIL THE END OF THE FREEWAY PROCEED ALONG R61 DIRECT TO BHIZANA TAXI RANK. RETURN:

DEPART FROM BHIZANA TAXI RANK AND TURN RIGHT INTO R61 FREEWAY PROCEED STRAIGHT UNTIL BEGINNING OF THE N2 FREEWAY NORTH BOUND AT SOUTHBROOM PROCEED ALONG THE N2 FREEWAY, TURN LEFT AT THE SEZELA INTERSECTION, TURN LEFT AGAIN INTO ESPERANZA SEZELA ROAD, OFF LOAD AT BURTON AND OFF LOAD AT NYUSWA, OFF LAOD AT KWA SHABALALA, OFF LOAD AT GILBHEN, OFF LOAD AT NDLOVIN AND OFF LOAD AT MAHLUBI STORE, OFF LOAD AT BHINIVA, OFF LOAD AT EPULANGWEN, OFF LOAD AT CHIBINI, OFF LOAD AT ESPERANZA, OFF LOAD AT ENGINE MOTOR GARAGE, OFF LOAD AT FNB BANK, OFF LOAD AT KISMET STORE AND OFF LOAD AT CHECKOUT STORE, PASS ROBOT TURN RIGHT AT UMZINTO TAXI RANK AND RETURN.



LGKZNG27-2018-OCT

REGION: ALL

Application Number: APP0104238

3) Applicant: ST MNGADI **ID NO.** 5311300375082

Association: MADADENI TAXI OWNERS ASSOCIATION

Existing Licence Holder: KB MNGADI

ID NO. 5304185566081

2) Gazette Number: LGKZNG27-2018-OCT

4) Applicant Address: P.O BOX 5623 MADADENI 2951

6) **Existing Licence Holder Address:**

P O BOX 10211 MADADENI KWA-ZULU NATAL 2951

Type of application: DECEASED TRANSFER AND NEW 8) 7)

OPERATING LICENCE

Vehicle Type: MINIBUS TAXI 9)

Operating Licence Number:

LGKZN0103000105

1 X 9-16 (SEATED) + 0 (STANDING) 10)

11) Region: AMAJUBA

12.1 FROM KWAHOFINA CANAN SECTION NEW SETTLEMENT HOUSING AND THE RIVERSIDE PROCEED STRAIGHT ON ROAD BETWEEN SECTION 3 AND RIVERSIDE HOUSING AT FOUR WAY STOP PROCEED STRAIGHT VIA METHODIST CHURCH VIA SECTION 1 CLINIC AND TAXI RANK, TURN RIGHT AT SECTION 1 RANK PROCEED STRAIGHT TURN LEFT AT KWAMAVUSO CORNER HOUSE PROCEED STRAIGHT TURN LEFT AT LUTHERAN CHURCH PROCEED STRAIGHT TURN RIGHT AT EMBONGOLWENI CHURCH, VIA BP GARAGE VIA AMAJUBA DISTRICT OFFICE IKHWEZI SECTION AND VIA SAPS STATION MADADENI AT ROBOT TURN RIGHT TO INGAGANE INTERSECTION, TURN RIGHT AT THE ROBOT CROSSING INGAGANE RIVER VIA MATUKUSA NEW TOWNSHIP AT KEYWAY MOTORS (MASTUKUSA) ROBOT PROCEED STRAIGHT VIA RAILWAY STATION KARBOCHEM, TURN LEFT ENTER ROAD N11 AND TURN RIGHT INTO ALLEN STREET TO NEWCASTLE, VIA ARBOR PARK TOWN HOUSES, PROCEED ON ALLEN STREET ENTER NEWCASTLE, TURN LEFT AT KIRKLAND STREET, TURN RIGHT AT VOORTREKKER STREET PROCEED STRAIGHT ACROSS TERMINUS STREET TAXI RANK RETURN WITH SAME ROUTE TO MADADENI TOWNSHIP.TURN RIGHT AT KEYWAY MOTORS ROBOT INTO ALBERT WESSWLS ROAD VIA EMABHODINI(NEWCASLE TEXTILE INDUSTRIES AND HEAVY ENGINEERING INDUSTRY), PROCEED STRAIGHT ENGEN GARAGE VIA FOUR WAY STOP PROCEED STRAIGHT, TURN RIGHT AT ROBOT VIA KARDBRO TESTING STATION, TURN RIGHT ENTER HARDWICK STREET, TURN LEFT AT KINGS HOTEL INTO HARDING STREET PROCEED STRAIGHT, TURN RIGHT AT BP GARAGE AND BRADROWS FURTHERS, INTO ALLEN STREET PROCEED STRAIGHT, TURN LEFT AT KIRKLANDS STREET, TURN RIGHT INTO VOORTRKKER STREET PROCEED STRAIGHT ACROSS TERMINUS STREET ENTER NEWCASTLE APPROVED TAXI RANK RETURN WITH SAME ROUTE TO MADADENI TOWNSHIP.



LGKZNG27-2018-OCT

REGION: ALL

Application Number: APP0104256 2)

3) Applicant: GM MBILI ID NO. 7811165442081

Association: ZAMOKUHLE TAXI ASSSOCIATION (PORT

SHEPS)

12.1

Existing Licence Holder: DA MBILI

ID NO. 5102065639089

Gazette Number: LGKZNG27-2018-OCT

4) **Applicant Address:** 17 HARMONY HEIGHTS 302 BERKSHIR DRIVE **NEW GERMANY** 3610

6) **Existing Licence Holder Address:**

1 X 15 (SEATED) + 0 (STANDING)

Operating Licence Number: LKNKZN0116651

P O BOX 2141 SARTAN ROAD **KWAZULU NATAL KWA-ZULU NATAL** 4250

Type of application: DECEASED TRANSFER AND NEW 8)

OPERATING LICENCE

Vehicle Type: MINIBUS

11) Region: UGU-OGWINI 1. PORT SHEPSTONE TO DURBAN:

> PORT SHEPSTONE ALONG RYDER STREET JOINING R102 TO HIBBERDENE LOAD HIBBERDENE, FAFA, UMKOMAAS, AMANZIMTOTI JOINING JOURNEY ROAD TO OFF LOAD ISIPHINGO, REUNION, WEMA TO BROOK STREET 61, AND RETURN TO PORT SHEPSTONE OFFLOAD, UMTHWALUME, HIBBERDENE TO PORT SHEPSTONE TAXI RANK RYDER STREET. RESTRICTION:

DURBAN TO PORT SHEPSTONE - NO PICK ON THE WAY TO BEFORE REACHING PORT SHEPSTONE.

12.2 2. PORT SHEPSTONE TO UMZINTO

> PORT SHEPSTONE TAXI RANK ALONG RYDER STREET JOINING R102 TO HIBBERDEN JOINING SEZELA ROAD TO UMZINTO TAXI RANK, AND RETURN TO PORT SHEPSTONE TAXI RANK OFF LOAD FAFA, HIBBERDENE DIRECT TO PORT SHEPSTONE TAXI RANK

12.3 3. PORT SHEPSTONE TO MTATA

> PORT SHEPSTONE TAXI RANK TO MANDELA DRIVE ALONG N2 IZINGILWENI- HARDING- KOKSTAD OFFLOAD MT AYLIFF, QUMBU, TSOLO, MT FREE TO UMTATA TO MADERIA STREET, AND RETURN TO PORT SHEPSTONE. OFFLOAD PADDOCK, MURCHISON, BOBOYI, MARBURG BATES DIRECT TO PORT SHEPSTONE TAXI RANK



LGKZNG27-2018-OCT

| | Province of KwaZulu-Natal | | REGION: ALL | |
|------|--|-----|---|--|
| 1) | Application Number: APP0104257 | 2) | Gazette Number: LGKZNG27-2018-OCT | |
| 3) | Applicant: AF MKHWANAZI ID NO. 5412135370080 Association: MASIBAMBISANE TAXI OWNERS ASSOCIATION | 4) | Applicant Address: P.O. BOX 226 JOZINI KWAZULU-NATAL 3969 | |
| 5) | Existing Licence Holder: NOT APPLICABLE ID NO. NOT APPLICABLE | 6) | Existing Licence Holder Address: NOT APPLICABLE | |
| 7) | Type of application: NEW OPERATING LICENCE | 8) | Operating Licence Number: LKNKZN0121264 | |
| 9) | Vehicle Type: MINIBUS | 10) | 1 X 14 (SEATED) + 0 (STANDING) | |
| 11) | Region: UMKHANYAKUDE | | | |
| 12.1 | ROUTE 1 MASIBAMBISANE LONG DISTANCE TAXI RANK FROM MKUZE TAXI RANK TO MBAZWANE MKUZE P2-8 TURN RIGHT P236 TURN RIGHT P444 TURN RIGHT TO P444 TO MBAZWANE AND RETURN BACK PICK AND DROP ON THE SAME ROUTES. | | | |
| 12.2 | ROUTE 2 FROM MKUZE TAXI RANK TO MSELENI MKUZE P2-8 TURN RIGHT P236 TURN RIGHT P444 TO MSELENI D 1885 AND RETURN BACK PICK AND DROP ON THE SAME ROUTES. | | | |
| 12.3 | ROUTE 3 FROM MKUZE TAXI RANK TO KWAJOBE MKUZE P2-8 TURN RIGHT P236 TURN RIGHT P444 TURN RIGHT D820 TO KWAJOBE AND RETURN BACK AND DROP | | | |
| 12.4 | ROUTE 4 FROM MKUZE TAXI RANK TO GUJINI MKUZE P2-8 TURN RIGHT P236 TURN RIGHT A1138 GUJINI AND RETURN PICK AND DROP ON THE SAME ROUTES | | | |
| 12.5 | ROUTE 5 FROM MKUZE TAXI RANK TO MHLEKAZI MKUZE P-2-8 TURN LEFT D 1887 TO MHLEKAZI AND RETURN BACK TO THE SAME ROUTES PICK AND DROP | | | |
| 12.6 | ROUTE 6 FROM MKUZE TAXI RANK TO VELAKUKHANYA MKUZEN2 TURN LEFT D 464 TURN RIGHT P2-8 TURN LEFT A1160 TURN RIGHT A1153 TOVELUKUKHANYA AND RETURN PICK AND DROP ON THE SAME ROUTES | | | |
| 12.7 | ROUTE 7 FROM MKUZE TAXI RANK TO TSHANENI P2-8 TURN LEFT A 1158 TSHANENI RETURN BACK PICK AND DROP ON THE SAME ROUTES | | | |
| 12.8 | ROUTE 8 FROM MKUZE TAXI RANK TO M AVELA STORE P2-8 TURN RIGHT P 236 TURN LEFT D1823 TO MAVEL AAND RETURN BACK PICK AND DROP ON THE SAME ROUTES | | | |
| 12.9 | ROUTE 9 FROM MKUZE TAXI RANK TO PONGOLA MKUZE N2 TO PONGOLA TOWN AND RETURN BACK PICK ON THE SAME ROUTES | | | |
| 12.1 | ROUTE 10 FROM MKUZE TAXI TO KWA SIKHEMELE MKUZE N2 D1834 AND GO STRAIGHT TO KWASIKHEMELELE A SAME ROUTES | _ | | |
| 12.1 | ROUTE 11 FROM MKUZE TAXI RANK TO EKUHLEHLENI MKUZE N2 TURN RIGHT P522 BHAMBANANA TURN LEFT P443 TO D 1841 TURN LEFT TO D19II EKUHLEHLENI CLINIC AND PICK AND DROP ON THE SAME ROUTES. | | | |



LGKZNG27-2018-OCT

| | nedion. ALL | |
|-------|---|--|
| 12.12 | ROUTE 12 FROM MKUZE TO MANYISENI CLINIC MKUZE N2 TURN RIGHT BHAMBANANA TURN LEFT P443 TO D1841 TO MANYISENI CLINIC AND RETURN TO THE SAME ROUTES PICK AND DROP. | |
| 12.13 | ROUTE 13 FROM MKUZE TAXI RANK TO INGWAVUMA MKUZE N2 TURN RIGHT P522 BHAMANANA TURN LEFT P443 TO INGWAVUMA AND RETURN BACK PICK AND DROP ON THE SAME ROUTES .MKUZE TO INGWAVUMA MKUZE N2 RIGHT P5232 TURN LEFT D850 P443 TO INGWAVUMA AND RETURN PICK AND DROP ON THE SAME ROUTES. | |
| 12.14 | ROUTE 14 FROM MKUZE TAXI RANK TO INGWAVUMA MKUZE N2 TURN RIGHT P522 TURN LEFT D 850 TURN LEFT D1837 TO INGWAVUMA AND RETURN PICK AND DROP ON THE SAME ROUTES | |
| 12.15 | ROUTE 15 FROM MKUZE TAXI RANK TO NDUMO TOWN MKUZE N2 RIGHT P522 BHAMBANANA TURN RIGHT P443 TURN LRFT P435 TO NDUMO AND RETURN BACK TO THE SAME ROUTES PICK AND DROP | |
| 12.16 | ROUTE 16 FROM MKUZE TAXI RANK TO HLUHLUWE MKUZE N2 TURN LEFT TO HLUHLUWE AND RETURN PICK AND DROP TO MKUZE TAXI RANK AND SAME ROUTES | |
| 12.17 | ROUTE 17 FROM MKUZE TAXI RANK TO MTUBATUBA MKUZE TAXI RANK EAGLE TO N2 TURN R102 TO MTUBATUBA AND RETURN PICK AND DROP TO MKUZE TAXI RANK AND SAME ROUTES | |
| 12.18 | ROUTE 18 FROM MKUZE TAXI RANK TO EMPANGENI MKUZE TAXI RANK EAGLE TO N2 R34 EMPANGENI STATION AND EMPANGENI TO NKWALINI P393 RETURN PICK AND DROP TO MKUZE TAXI RANK AND SAME ROUTES | |
| 12.19 | ROUTE 19 FROM MKUZE TAXI RANK TO KWANGWANASE, MKUZE N2 TURN RIGHT P522 BHAMBANANA TURN RIGHT TO KWANGWANASE AND RETURN BACK PICK AND DROP ON THE ROUTES | |
| 12.20 | | |
| 12.21 | ROUTE 21. FROM MKUZE TO CARLTONVILLE TURN LEFT KELBE ROAD TURN RIGHT EAGLE ROAD TO RIGHT TO KINGFISH ROADTURN RIGHT N2 STRAIGHT TO PONGOLA, PIET RETIEF ERMELO TURN RIGHT EAGLE ROAD TO RIGHT TO KINGFISH TURN RIGHT TO R23 TURN LEFT TO R21 | |
| 12.22 | ROUTE 22. FROM APPROVED TAXI RANK IN MKUZE TO PARK CITY IN JOHANNESBURG TURN LEFT KLEBE ROAD TURN RIGHT EAGLE ROAD TURN RIGHT TO KINGFISH TURN TO N2 STRAIGHT TO PONGOLA, PIET RETIEF, EMELO TURN RIGHT R23 TURN LEFT R21 TURN RIGHT R11 TURN LEFT MURRAY STREET R29 TO BETHAL, TURN LEFT R29 TRIOCHARD KINROS ALENDRA, AND SPRINGS N17 TURN RIGHT VYFDELAAN R29 TURN RIGHT R51 PAUL KRUGER HOOFWEG TURN LEFT TO BENONI R29 TURN LEFT TO VOORTREKKER STRAIGHT TO BENONI TAXI RANK TURN TO PIANTATION STREET M2, TURN LEFT TO RISSIK TURN RIGHT DIVILLERS TO PARK CITY IN JOHANNESBURG OR TUEN LEFT JEOXLOVO TURN LEFT TO WOLMARNE AND TURN LEFT HARRISION TO DEVILLERS TO PARK CITY IN JOHANNESBURG AND RETURN. | |



LGKZNG27-2018-OCT

| | Province of KwaZulu-Natal | REGION: ALL |
|-------|--|--|
| 12.23 | ROUTE 23 FROM:MKUZE TAXI RANK TO NONGOMA TURN LEFT TO KLEBE ROJ TURN RIGHT TO KINGFISHER ROAD CROSS N2 R618 TURN RIGHT DROP AND RETURN TO THE SAME ROUTE. | |
| 12.24 | ROUTE 24 FROM: MKUZE TAXI RANK TO ULUNDI TURN LEFT TO KLEBE ROAD RIGHT KINGFISHER CROSS N2 TO R618 TURN RIGHT TO R66 TO UL TO THE SAME ROUTE. | |
| 12.25 | ROUTE 25 FROM:MKUZE TAXI RANK TO HLABISA TAXI RANK TURN LEFT KLEE AVE TURN RIGHT TO KINGFISHER ROAD TURN LEFT TO N2 TURN F TURN LEFT TO P235/2 TURN RIGHT TO HLABISA TAXI RANK PICK A SAME ROUTE. | RIGHT TO P450 TURN LEFT TO P470 |
| 12.26 | ROUTE 26 FROM:MKUZE TAXI RANK TO MASHAVANE TURN LEFT TO KLEBE R TURN RIGHT TO KINGFISHER TURN RIGHT TO N2 TURN RIGHT TO TO P443 TURN RIGHT D 1842 PICK AND DROP AND RETURN TO TH | P522 TURN LEFT TO P522 TURN LEFT |
| 12.27 | ROUTE 27 FROM:MKUZE TAXI RANK TO NDONSA TURN LEFT TO KLEBE ROAD RIGHT TO KINGFISHER ROAD TURN RIGHT TO N2 TURN RIGHT TO DROP AND RETURN TO THE SAE ROUTE. | |
| 12.28 | ROUTE 28 FROM:MKUZE TAXI RANK TO MANGQUNGUBEZANA TURN LEFT KLI TO KINGFISHER ROAD TURN LEFT TO P/8 TURN LEFT TO D 1887 PI SAME ROUTE. | |
| 12.29 | ROUTE 30 FROM:MKUZE TAXI RANK TO BIVA TURN LEFT KLEBE ROAD TURN KINGFISHER TURN RIGHT N2 TURN RIGHT P522 TURN P522 TURN I STRAIGHT TO BIVA PICK & DROP AND RETURN ON THE SAME ROU | P449 TURN LEFT D9 TURN RIGHT D21 |
| 12.30 | ROUTE 31 FROM:MKUZE TAXI RANK TO GOLELA TURN LEFT KLEBE ROAD TU RIGHT KINGFISHER TURN RIGHT N2 TURN RIGHT TO GOLELA PICK ON THE SAME ROUTE. | |
| 12.31 | ROUTE 32 FROM:MKUZE TAXI RANK TO STANGER TURN LEFT KLEBE ROAD T KINGFISHER TURN LEFT N2 TURN RIGHT R102 A EMPANGENI,MTU MANDENI TO STANGER TAXI RANK AND RETURN ON THE SAME RO | NZINI,GINGINDLOVU,MANDENI TO |
| 12.32 | ROUTE 33 FROM:MKUZE TAXI RANK TO MABUYAKHULU TURN LEFT KLEBE RORIGHT KINGFISHR TURN RIGHT N2 TURN RIGHT P522 TURN LEFT FRETURN ON THE SAME ROUTE. | |
| 12.33 | ROUTE 34 FROM:MKUZE TAXI RANK TO MABIBI TURN LEFT KLEBE ROAD TUR KINGFISHER TOP2-8TURN RIGHT TO P23 TURN RIGHT TO P444 TUF D1850 TO MABIBI PICK AND DROP AND RETURN ON THE SAME RO | RN LEFT TO R22 TURN RIGHT TO |
| 12.34 | ROUTE 35 FROM:MKUZE TAXI RANK TO EBUHLENI TURN LEFT KLEBE ROAD T KINGFISHER CROSS N2 TO R618 TURN LEFT D180 TURN RIGHT TO DROP AND RETURN ON THE SAME ROUTE. | |
| 12.35 | ROUTE 29 FROM:MKUZE TAXI RANK TO THABAZIMBI TAXI RANK TURN LEFT K AVE TURN RIGHT KINGFISHER TURN RIGHT N2JOIN N17 TURN RIG TURN RIGHT N1 TURN LEFT N4 TURNRIGHT R511 TURN R510 TURN LEFTVANDEEJJL TURN RIGHT TO THABAZIMBI TAXI RANK ANDRET MKUZE TAXI TO PRETORIA TAXI RANK TURN LEFT KLEBE ROAD TU KINGFISHER TURN RIGHT N2 JOIN N17 R545 TURN LEFT N4 JOIN M TURN RIGHT TURN RIGHT IN PRETORIA TAXI RANK AND RETURN C | HT BETHAL R545 TURN LEFT N4 N RIGHT ELAND STREET TURN TURN ON THE SAME ROUTE FROM JRN RIGHT EAGLE AVE TURN RIGHT 12 TURN RIGHT VENDEN STREET |



LGKZNG27-2018-OCT

| | REGION: ALL | | |
|-------|---|--|--|
| 12.36 | ROUTE 36 FROM:MKUZE TAXI RANK TO MANABA TURN LEFT KLEBE ROAD TURN RIGHT EAGLE AVE TURN LEFT KINGFISHER TURN LEFT P2-8 TURN TO P236 TURN RIGHT TO P444 TURN LEFT D1882 PICK AND DROP AND RETURN ON THE SAME ROUTE. | | |
| 12.37 | ROUTE 37 FROM:MKUZE TAXI RANK TO EMKHONJENI TURN LEFT KLEBE ROAD TURN RIGHT EAGLE AVE TURN RIGHT KINGFISHER TURN RIGHT N2 TURN RIGHT P522 TURN RIGHT P449 7KM PICK AND DROP AND RETURN ON THE SAME ROUTE. | | |
| 12.38 | ROUTE 38 FROM:MKUZE TAXI RANK TO EKUKHANYENI TURN LEFT KLEBE ROAD TURN RIGHT EAGLE AVE TURN RIGHT KINGFISHER TURN RIGHT N2 TURN RIGHT P522 TURN LEFT P443 TO BHAMBANANA TURN RIGHT P443D1842 PICK AND DROP AND RETURN ON THE SAME ROUTE. | | |
| 12.39 | ROUTE 39 FROM:MKUZE TAXI RANK RANK TO GERMISTONE TAXI RANK TURN LEFT KLEBE ROAD TURN RIGHT EAGLE AVE TURN RIGHT KINGFISHER TURN RIGHT STRAIGHT TO PONGOLA, PIET RETIEF, ERMELO TURN RIGHT R23 TURN LEFT MURRAY STREET R29 TO BETHAL, TRICHARD, KINROSS, LEANDRA R51 PAUL KRUGER, HOUFWEG TURN LEFT TO VOORTRKKER TO BENONI RANK TURN LEFT TO R21 OR R17 TO GERMISTONE TAXI RANK AND RETURN ON THE SAME. | | |
| 12.40 | ROUTE 40 FROM:MKUZE TAXI RANK TO NQUTSHINI TURN LEFT KLEBE ROAD TURN RIGHT EAGLE AVE TURN RIGHT KINGFISHER TURN LEFT N2TURN R22 TURN RIGHT D675,PICK AND DROP AND AND RETURN ON THE SAME ROUTE. | | |
| 12.41 | ROUTE 41 FROM:MKUZE TAXI RANK TO VRYHEID TAXI RANK TURN LEFT KLEBE ROAD TURN EAGLE AVE TURN RIGHT N2 TURN LEFT R69 TURN LEFT R66 TURN RIGHT TO TAXI RANK AND RETURN ON THE SAME ROUTE. | | |
| 12.42 | ROUTE 42 FROM:MKUZE TAXI RANK TO EKUHLEHLENI MKUZE N2 TURN RIGHT P522 BHAMBANANA TURN P443 TO D1841 TURN LEFT TO D1911 EKUHLEHLENI CLINIC AND PICK AND DROP ON THE SAME ROUTES. | | |
| 12.43 | ROUTE 43 FROM:MKUZE TO DURBAN TAXI RANK TURN RIGHT EAGLE ROAD TURN LEFT N2 TURN RIGHT EMPANGENI MTHUNZINI GINGINDLOVU STANGER UMHLALI SHAKASKRAAL TONGAAT VERULAM MOUNT EDGEMBE AVOCA TO DURBAN AND RETURN FROM MKUZE TAXI RANK TURN RIGHT EAGLE ROAD TURN LEFT TO DURBAN AND RETURN FROM MKUZE TAXI RANK TURN RIGHT EAGLE ROAD TURN LEFT TO DURBAN AND RETURN TO THE SAME ROUTES. | | |
| 12.44 | ROUTE 44 FROM:APPRPOVED TAXI RANK IN MKUZE TO KLERSDORP TURN LEFT KLEBE ROAD TURN RIGHT EAGLE ROAD TO RIGHT TO KINGFISH TURN RIGHT N2 STRAIGHT TO PONGOLO,PIET-RETIEF,ERMELO TURN RIGHT TO R23 TURN LEFT TO R21 TURN RIGHT TO R11 TURN LEFT TO MURRAY STREET R29 TO BETHAL TURN LEFT TO R29 TRIOCHARD,KINROSE ALENDRA TURN LEFT TO R50 TURN RIGHT TO N17 TURN LEFT TO N3 TURN LEFT TO N12 TURN LEFT TO ANDERSON. | | |
| 12.45 | ROUTE 45 FROM APPROVED NDUMO TAXI RANK TO JOHANNESBURG TURN LEFT TO P443 TURN RIGHT TO d 1841 MANYISENI STRAIGHT TURN LEFT TO P443 TURN BHAMBANANA TURN RIGHT P522 TO JOZINI NKONKONI TURN RIGHT TO N2 PONGOLA PIET EMELO TURN RIGHT TO R23 TURN RIGHT TO R23 TURN LEFT TO MURRAY STREET R29 TO BETHAL,TRICHARD,KINROSE DEVON SPRINGS TURN RIGHT R51 PAUL KRUGER HOOFWEG TURN LEFT TO VOORTREKKER TO BENONI RANK TURN LEFT TO R21 TO BOKSBURG TURN RIGHT TO R29 OR N17 TO GERMANY TAXI RANK TURN TO LEFT PLANTATION STREET M2 TO JOHANNESBURG TURN LEFT RISSIK AND TURN RIGHT TO DIVILLIERS TO PARK CITY AND RETURN,OR TURN TO JOESLOVO TURN LEFT TO WOLMARANE TURN LEFT TO HARRISON TURN LEFT TO DEVILLIERS TO PARK CITY AND RETURN. | | |
| 12.46 | ROUTE 46 FROM APPROVED TAXI RANK IN MKUZE TO WELKOM TURN LEFT KLEBE ROAD TURN EAGLE ROAD TURN RIGHT TO R11 TURN LEFT TO MURRAY STREET R29 BETHAL TRICHARD KINROSS,ALENDRA,DEVON, SPRING N17 TURN LEFT TO N3 TURN LEFT TO N12 CARITONVILLE POTCHEPSTROOM TO WELKOM RANK AND RETURN. | | |



LGKZNG27-2018-OCT

| | | | REGION: ALL | |
|------|---|---|---|--|
| 1) | Application Number: APP0104261 | 2) | Gazette Number: LGKZNG27-2018-OCT | |
| 3) | Applicant: NR SHEZI ID NO. 7012265350080 Association: IZINGOLWENI TAXI OWNERS ASSOCIATION | 4) | Applicant Address: PO BOX 163 NQABENI IZINGOLWENI KWA-ZULU NATAL 4680 | |
| 5) | Existing Licence Holder: NOT APPLICABLE ID NO. NOT APPLICABLE | 6) | Existing Licence Holder Address: NOT APPLICABLE | |
| 7) | Type of application: NEW OPERATING LICENCE | 8) | Operating Licence Number: NOTAVAILABLE | |
| 9) | Vehicle Type: MINIBUS | 10) | 1 X 14 (SEATED) + 0 (STANDING) | |
| 11) | Region: UGU-OGWINI | | | |
| 12.1 | FROM APPROVED TAXI RANK IN IZINGOLWENI, TUR PROCEED ALONG M4 TO DURBAN APPROVED TAXI FORWARD ROUTE IN REVERSE. | | | |
| 12.2 | IZINGOLWENI TO EDEN STORE FROM IZINGOLWENI TAXI RANK TAKE P284 TO EDEN STORE APPROVED TAXI RANK. OFFLOAD, LOAD AND RETURN ALONG THE FORWARD ROUTE IN REVERSE. | | | |
| 12.3 | | FROM IZINGOLWENI TAXI RANK TURN LEFT TO N2-22.PROCEED ALONG N2-22 INTO HARDING TAXI RANK.OFFLOAD, LOAD AND RETURN ALONG THE FORWARD ROUTE IN REVERSE. | | |
| 12.4 | FROM IZINGOLWENI TAXI RANK TAKE P284 AND TURN LEFT TO P732 AND STRAIGHT TO MARGATE TAXI RANK AND RETURN ALONG THE SAME ROUTE. | | | |
| 12.5 | FROM IZINGOLWENI TAXI RANK TAKE P284, TURN LEFT TO P57 ROAD AND INTO BIZANA TAXI RANK. OFFLOAD, LOAD AND RETURN ALONG THE FORWARD ROUTE IN REVERSE. | | | |
| 12.6 | IZINGOLWENI TO ORIBI FLATS FROM IZINGOLWENI TAXI RANK TURN TO N2-22 ORI | IZINGOLWENI TO ORIBI FLATS FROM IZINGOLWENI TAXI RANK TURN TO N2-22 ORIBI FLATS AND RETURN ALONG THE SAME ROUTE. | | |
| 12.7 | IZINGOLWENI TO THONJENI / MAHLABATHINI. | | | |
| | FROM IZINGOLWENI TAXI RANK, TURN LEFT TO N2- MAHLABATHINI AND RETURN ALONG THE SAME RO | | JRN RIGHT TO D860 TO THONJENI / | |
| 12.8 | IZINGOLWENI TO THUNGWA TAXI RANK. | | | |
| | FROM IZINGOLWENI TAXI RANK TURN LEFT TO N2-2 OFFLOAD, LOAD AND RETURN ALONG THE FORWA | | | |
| 12.9 | IZINGOLWENI TO PORT SHEPSTONE TAXI RANK. | | | |
| | FROM IZINGOLWENI TAXI RANK TAKE P284, THEN T SHEPSTONE TAXI RANK AND RETURN ALONG THE | | | |
| 12.1 | IZINGOLWENI TO CHIBINI FROM APPROVED TAXI RANK IN IZINGOLWENI TURN RIGHT INTO P284,INTO N2,TURN LEFT INTO P58, TO CHIBINI TAXI RANK. OFF LOAD, LOAD AND RETURN ALONG THE FORWARD ROUTE IN REVERSE. | | | |
| 12.1 | IZINGOLWENI TO GCILIMA FROM APPROVED TAXI RANK IN IZINGOLWENI, INTO P284. PROCEED ALONG P284 INTO APPROVED TAXI RANK BAMBULA TAXI RANK, TURN LEFT TO P732 ROAD TO GCILIMA TAXI RANK, OFFLOAD, LOAD AND RETURN ALONG THE FORWARD ROUTE IN REVERSE. | | | |



LGKZNG27-2018-OCT

REGION: ALL

1) Application Number: APP0104265

Applicant: NB NGWENYA ID NO. 6405315430087

3)

Association: ESTCOURT DISTRICT TAXI ASSOCIATION

5) Existing Licence Holder: NOT APPLICABLE

ID NO. NOT APPLICABLE

7) Type of application: NEW OPERATING LICENCE

9) Vehicle Type: MINIBUS

11) Region: UTHUKELA

2) Gazette Number: LGKZNG27-2018-OCT

4) Applicant Address: P.O BOX 947 MOOI RIVER 3310

6) Existing Licence Holder Address: NOT APPLICABLE

8) Operating Licence Number: NOTAVAILABLE

10) 1 X 14 (SEATED) + 0 (STANDING)

12.1 15. ESCOURT TO DURBAN

FROM APPROVED TAXI RANK IN ESCOURT INTO ALEXANDRA STREET INTO ALBERT STREET, INTO DRUMMOND ROAD, INTO LORNE STREET, INTO R103, INTO N3, TURN LEFT INTO OLD DUTCH ROAD, TURN RIGHT INTO MARKET ROAD, TOWARDS WILLIAMS ROAD TURN RIGHT BEHIND ENGLISH MARKET COMPLEX, TO WARWICK AVENUE, INTO UNIVERSITY LANE, TURN RIGHT TO UNIVERSITY PARK TAXI RANK.

NO LOADING PASSENGERS ALONG THE WAY, OFFLOADING PASSENGERS AT RANK NO. 233 LOADING AND RETURN AS PER ROUTE 15.2.

15.1 ALTERNATIVE ROUTE

ON LEAVING THE N3, TURN LEFT TO BEREA SOUTH, TURN RIGHT INTO BOTANIC GARDENS, INTO BEREA ROAD, AND PROCEED ALONG BEREA ROAD, TURN LEFT TO UNIVERSITY PARK TAXI RANK, OFFLOADING PASSENGERS AT RANK NO 233.

15.2 RETURN JOURNEY

DEPART FROM RANK NO. 233, TURN RIGHT INTO WILLIS ROAD, TURN LEFT TO WARWICK AVENUE, TURN LEFT INTO COMMONAGE ROAD, INTO THE N3 AND PROCEED DIRECT INTO ESCOURT, ENTERING ALONG R103, AND THE REMAINDER OF THE FORWARD ROUTE IN REVERSE.

9)



GAZETTE

LGKZNG27-2018-OCT

REGION: ALL

1) Application Number: APP0104267

3) Applicant: HM MPOFANA ID NO. 7201075434081

Association: GAMALAKHE TAXI OWNERS

ASSOCIATION

5) Existing Licence Holder: NOT APPLICABLE

ID NO. NOT APPLICABLE

2) Gazette Number: LGKZNG27-2018-OCT

4) Applicant Address: P.O BOX 1486 MANABA 4276

6) Existing Licence Holder Address:

NOT APPLICABLE

7) Type of application: NEW OPERATING LICENCE 8) Operating Licence Number: NOTAVAILABLE

Vehicle Type: MINIBUS 10) 1 X 15 (SEATED) + 0 (STANDING)

11) Region: UGU-OGWINI

12.1 GAMALAKHE TO PORT SHEPSTONE VIA SHELLY BEACH ROUTE DESRIPTION:

FROM GAMALAKHE TOWNSHIP, OUR TAXIS PROCEED STRAIGHT TO ST MICHAELS USING KNOX GORE ROAD, TURN LEFT ONTO MARINE DRIVE, PROCEED TO R620, TURN RIGHT ONTO R012, TURN LEFT ONTO BAZLEY STREET, TURN RIGHT ONTO REYNOLD STREET, TURN LEFT ONTO DENNIS SHEPSTONE STREET AND BACK, TURN LEFT ONTO RYDER STREET, TURN LEFT ONTO BAZLEY STREET, TURN LEFT ONTO REYNOLD STREET, TURN LEFT ONTO MBANGO VALLEY AND BACK, TURN LEFT ONTO ALBERVILLE ROAD, TURN LEFT ONTO UMZIMKHULU SUGAR MILL ROAD /OLD DURBAN ROAD, TURN RIGHT ONTO N2 AND BACK TO R102, TURN LEFT ONTO MAIN HARDING THROUGH ESCOMBE STREET, TURN RIGHT ONTO REYNOLD STREET OR STRAIGHT TO AIKEN STREET, TURN RIGHT ONTO R102/N2,TURN LEFT ONTO R620 BACK TO GAMALAKHE USING THE ROUTE MENTIONED ABOVE.

STOPPING POINTS.

FROM GAMALAKHE TOWNSHIP, INKULU, EMQOLOMBENI, QINABOUT, ESIGEDLENI, KWAXABA AND THEMBELIHLE PICKING AND DROPPING OFF PASSENGERS IN THE FOLLOWING AREA:- ST MICHAELS, SURF BAY, MYOLA, BEAXH TERMINUS, DAWN VIEW, OLD MAC DONALD, SHELLY BEACH, DRIVE IN NASH SERVICE STATION, ESAVIDI TECHNICAL COLLEGE, ZEBRA-MBANGO VALLEY, OGWINI REGIONAL OFFICE, PICKS PAY, PORT SHEPSTONE PROVINCIAL HOSPITAL, PORT SHEPSTONE POST OFFICE SHOPRITE CHECKERS, O.K. FURNITURE STORE, PORT SHEPSTONE HIGH SCHOOL, PORT SHEPSTONE JUNIOR PRIMARY, PORT SHEPSTONE SENIOR PRIMARY, SUID-NATAL HOERSKOOL, SUID-NATAL PRIMERE SKOOL, PORT SHEPSTONE PRIMARY, PORT SHEPSTONE SECONDARY SCHOOL, JAI HINDU PRIMARY, R.A. ENGAR PRIMARY, MARBURG PRIMARY, MERLEWOOD PRIMARY, MERLEWOOD SECONDARY, MARBURG SECONDARY, MERLEWOOD PRIMARY, MARBURG SECONDARY, MERLEWOOD PRE-PRIMARY SCHOOL. DECISION: APPROVED.



LGKZNG27-2018-OCT

REGION: ALL

12.2 GAMALAKHE TO PORT SHEPSTONE ROUTE DESCRIPTION:

FROM GAMALAKHE TOWNSHIP, TURN LEFT ONTO IZOTSHA/ OLD MAIN BUSHVALE ROAD, TURN RIGHT ONTO R102, TURN LEFT ONTO MAIN HARDING ROAD TO ESCOMBE STREET, TURN RIGHT ONTO AIKEN STREET, TURN LEFT ONTO REYNOLD STREET, TURN LEFT ONTO BAZLEY STREET, TURN RIGHT ONTO N2/R102, TURN LEFT ONTO R620, TURN LEFT ONTO MARINE DRIVE, TURN LEFT TO MARGATE TOWN, TURN RÍGHT ONTO ERASMUS RÓAD, PROCEED ONTO WARTSKI DRIVE, PROCEED TO ROOSEVELDT ROAD, TURN LEFT ONTO TEDDER ROAD AND BACK, TURN LEFT ONTO BOBBY LOCK ROAD, TURN ONTO LOUIS BOTH AVENUE, TURN LEFT ONTO LINKS ROAD, PROCEED TO BOBBY LOCK ROAD, AND TURN RIGHT ONTO BUSHVALE ROAD OR FROM BOBBY LOCK ROAD TURN RIGHT TO LINKS ROAD, TURN LEFT TO TEDDER ROAD, PROCEED TO ALEXANDER ROAD, TURN LEFT ONTO BUSHVALE ROAD TO GAMALAKHE OR BACK TO PORT SHEPSTONE. STOPPING POINTS: PICK UP AND DROP OF PASSENGERS FROM THE FOLLOWING AREAS:- GAMALAKHE TOWNSHIP, INKULU, QINABOUT, ESIGEDLENI, KWAXABA, EMQOLOMBENI, MARBURG, PORT SHEPSTONE TOWN, ZEBRA / MBANGO VALLEY, OGWINI REGIONAL OFFICE, NASH SERVICE STATION, PORT SHEPSTONE / ESAVIDI TECHNICAL COLLEGE, PORT SHEPSTONE HOSPITAL, PICK 'N PAY, PORT SHEPSTONE POST OFFICE, O.K. FURNITURE, SHOPRITE CHECKERS, OLD MAC DONALD, DAWN VIEW, BEACH TERMINUS, MYOLA SURF BAY, ST MICHAEL'S SHELLY BEACH, ESKOM, IVUNGU, IKOMITI EZINYONINI, MANABA FEDERATED TIMBERS, BP GARAGE, ENGINE GARAGE, SPAR SUPERMARKET, MANABA, ENKONGWENI, MARGATE TOWN, CHECKERS, SHOPRITE TOWN, CHECKERS, SHOPRITE CHECKERS, CHECKERS, MARGATE POLICE STATION, PICK IN PAY, VILLAGE OF HAPPINESS, MARGATE SPORTS SCHOOL, MARGATE PROVINCIAL HOSPITAL, MARGATE PRE-PRIMARY, MARGATE PRIMARY, MARGATE AIRPORT, SOUTH COAST ACADEMY, KWAGXAGXA, EZINSIMBINI/ LUSTRE PLATING, KWAMALANDELA, MARGATE EXTENSION 3&7.

12.3 GAMAI AKHE TO PORT SHEPSTONE VIA IZOTSHA

FROM GAMALAKHE TOWNSHIP PROCEED TO LAMALIA, TURN LEFT ONTO IZOTSHA/ BUSHVALE ROAD, PROCEED TO MARBURG, TURN LEFT ONTO HARDING ROAD/ N2 AND BACK, TURN LEFT ONTO UMZIMKHULU SUGAR MILL ROAD, TURN RIGHT ONTO ALBERSVILLE ROAD, TURN RIGHT ONTO MBANGO VALLEY ROAD AND BACK, TURN RIGHT ONTO ALBERSVILLE ROAD, PROCEED ONTO REYNOLD STREET, TURN RIGHT ONTO DENNIS PORT SHEPSTONE STREET, PROCEED TO MARINE DRIVE AND BACK, TURN RIGHT ONTO REYNOLD STREET, TURN LEFT ONTO BAZLEY STREET, TURN LEFT ONTO R102, TURN LEFT ONTO R102, TURN LEFT ONTO AIKEN STREET AND TURN LEFT ONTO ESCOMBE STREET AND BACK TO GAMALAKHE. STOPPING POINTS: GAMALAKHE - MARGATE TAXI OWNERS ASSOCIATION'S TAXIS TRANSPORT PASSENGERS FROM GAMALAKHE TOWNSHIP, IMKULU, QINABOUT, ESIGEDLENI, EMQOLOMBENIAND THEMBALIHLE FULL OF PASSENGERS PICKING AND DROPPING OF PASSENGERS IN THE FOLLOWING AREA: IZOTSHA, EMNQAMULEZWENI, SKOGHEIM, MARBURG BATES AND PORT SHEPSTONE TOWN, PICK AND DROP OFF LEARNERS AT MARBURG SECONDARY, MELERWOOD SECONDARY, MERLEYWOOD PRIMARY, MERLEWOOD PRE-PRIMARY MARBURG PRIMARY, R.A ENGAR PRIMARY, PORT SHEPSTONE PRIMARY, JAI HINDU PRIMARY, PORT SHEPSTONE SECONDARY, PORT SHEPSTONE JUNIOR AND SENIOR PRIMARY, SUID-NATAL HOERSKOOL. PORT SHEPSTONE PROVINCIAL HOSPITAL, PORT SHEPSTONE HIGH SCHOOL, PICK 'N PAY, PORT SHEPSTONE POST OFFICE, O.K. FURNITURE, SHOPRITE CHECKERS AND BACK TO GAMALAKHE TOWNSHIP.



LGKZNG27-2018-OCT

REGION: ALL

12.4 GAMALAKHE VIA MARGATE TO PORT SHEPSTONE ROUTE DESCRIPTION

MARGATE - GAMALAKHE TAXI OWNERS ASSOCIATION TAXIS FROM THEIR PICK UP POINT IN MARGATE TOWN PICK UP PASSENGERS FROM MARGATE USING MARINE DRIVE, TURN RIGHT ONTO ERAMUS ROAD, PROCEED TO WARSTKI DRIVE, ROOSEVELDT STREET, TURN RIGHT ONTO ALEXANDER ROAD, TURN RIGHT ONTO TEDDER STREET, PROCEED TO LOUIS BOTHA AVENUE, LINKS ROAD, BOBBY LOCK AND BACK TO PETER ROAD, PROCEED TO ROOSEVELDT STREET, WARSTKI DRIVE, TURN LEFT ONTO R620, PROCEED TO MARINE DRIVE, TURN RIGHT ONTO R102, TURN LEFT ONTO BAZLEY STREET TURN RIGHT ONTO CONNER STREET, TURN LEFT ONTO REYNOLD STREET, TURN LEFT ONTO DENNIS SHEPSTONE STREET, AND BACK TO RYDER STREET, TURN RIGHT ONTO ESCOMBE STREET, TURN LEFT ONTO ROBINSON STREET, TURN LEFT ONTO REYNOLD STREET, TURN LEFT ONTO MBANUO VALLEY ROAD AND BACK, TURN LEFT ONTO ALBERSVILLE ROAD, TURN LEFT ONTO UMZIMKHULU/OLD DURBAN ROAD, TURN RIGHT ONTO N2 AND BACK. TURN LEFT ONTO MAIN HARDING ROAD, PROCEED TO ESCOMBE STREET, RETURN TO MARGATE USING THE SAME ROUTE AS MENTIONED ABOVE. STOPPING POINTS: OUR TAXIS FROM OUR PICK UP POINTS IN MARGATE PICK UP AND DROP OFF PASSENGERS FROM THE FOLLOWING AREAS: CHECKERS, PRIDE AND PRIDE, MARGATE TOWN, MARGATE POLICE STATION, PICK 'N PAY, SHOPRITE CHECKERS, MARGATE SPORTS SCHOOL MARGATE PRE - PRIMARY, VILLAGE OF HAPPINESS, MARGATE PRIVATE HOSPITAL, EXTENSION 3&7 MARGATE AIRPORT, EZIMSIMBINI, /LUSTRE PLATINU, KWAMALANDELA, KWAGXAGXA, SOUTH COAST ACADEMY, ENKONGWENI, MANABA, EZINYOWINI, KOMITI, ST MICHAEL'S, SURF BAY, ESKOM, SHELLY BEACH, MYOLA, BEACH TERMINUS, DRIVE INN, DAWN VIEWOLD MAC DONALD, NASH SERVICE STATION, PORT SHEPSTONE/ESYIDI TECHNICAL COLLEGE, DUWINI REGIONAL OFFICE, OSLO BEACH, /ZEBRA/ UMBAUGO VALLEY, PICK N'PAY, PORT SHEPSTONE HIGH SCHOOL, PORT SHEPSTONE PROVINCIAL HOSPITAL, PORT SHEPSTONE JUNIOR PRIMARY, PORT SHEPSTONE SENIOR PRIMARY, SUID NATAL HOER SKOOL, PORT SHEPSTONE SENIOR PRIMARY, PORT SHEPSTONE PRIMARY, PORT SHEPSTONE SECONDARY, JAIHINDU, MARBURG PRIMARY, MERLERWOOD PRIMARY, MERLEWOOD PRE/PRIMARY, MERLEWOOD SECONDARY, MARBURG SECONDARY, AND BACK TO MARGATE USING THE ABOVE MENTIONED ROUTE. DECISION: APPROVED.

12.5 GAMALAKHE TO MARGATE.

FROM GAMALAKHE TAXI RANK, TURN RIGHT INTO BUSHVALE ROAD, TURN LEFT INTO BOBBY LOCK, TURN RIGHT INTO TEDDER ROAD AND BACK, TURN LEFT ONTO LOUIS BOTHA AVENUE, TURN RIGHT INTO BOBBY LOCK, TURN, RIGHT ONTO LINKS ROAD, TURN RIGHT ONTO ROOSEVELDT ROAD, PASS SEASLOPES, PROCEED TO WARTSKI DRIVE, THROUGH ERASMUS ROAD, TURN RIGHT ONTO MARINE DRIVE, PROCEED TO R620 THROUGH TO MARINE DRIVE, TURN RIGHT ONTO R102, TURN LEFT ONTO BAZLEY STREET, TURN LEFT ONTO REYNOLD STREET, TURN LEFT ONTO DENNIS SHEPSTONE STREET AND BACK, TURN LEFT ONTO RYDER STREET, TURN RIGHT ONTO ESCOMBE STREET, TURN LEFT ONTO REYNOLD, TURN LEFT ONTO MBANGO VALLEY ROAD AND BACK TO ALBERSVILLE ROAD, TURN LEFT ONTO UMZIMKHULU SUGAR MILL ROAD PROCEED TO MARBURG, TURN RIGHT ONTO R102 AND BACK, TURN LEFT ONTO MAIN HARDING ROAD OR PROCEED TO R102 AND BACK TO PORT SHEPSTONE.

STOPPING POINTS.

FROM GAMALAKHE TOWNSHIP, INKULU, QINABOUT, ESIGEDLENI, EMQOLOMBENI, ESIKHALENI, THEMBALIHLE AND KWAXABA TO MARGATE, PICKING UP AND DROPPING OFF PASSENGERS IN THE FOLLOWING AREA: MARGATE EXTENSION 3&7, EZINSIMBI/ LUSTRE PLATING, MARGATE PRIVATE HOSPITAL MARGATE SPORT SCHOOL, MARGATE PRE-PRIMARY SCHOOL, MARGATE PRIMARY SCHOOL, SOUTH COAST ACADEMY, MARGATE POLICE STATION, VILLAGE OF HAPPINESS, CHECKERS, PICK N PAY, SHOPRITE CHECKERS, KWAMALANDELA, KWAGXAGXA, ENKONGWENI, MANABA, EZINYONINI, IVUNGU, IKOMITI ST MICHAEL'S SURF BAY, SHELLY BEACH, MYOLA BEACH TERMINUS, OLD MAC DONALD, DRIVE-IN, DAWN VIEW, NASH SERVICE STATION, PORT SHEPSTONE / ESAVIDI TECHNICAL COLLEGE, OGWINI REGIONAL OFFICE, OSLO BEACH, ZEBRA/MBANGO VALLEY, PICK 'N PAY, PORT SHEPSTONE PROVINCIAL HOSPITAL, PORT SHEPSTONE POST OFFICE, SHOPRITE CHECKERS IN PORT SHEPSTONE TOWN, PORT SHEPSTONE HIGH SCHOOL, PORT SHEPSTONE JUNIOR PRIMARY SCHOOL, PORT SHEPSTONE SENIOR PRIMARY, SUID-NATAL HOERSKOOL, PORT SHEPSTONE PRIMARY SCHOOL, PORT SHEPSTONE SECONDARY SCHOOL, JAIHINDU PRIMARY SCHOOL, MARBURG PRIMARY SCHOOL, R.A ENGAR PRIMARY SCHOOL, MERLEWOOD SECONDARY SCHOOL, MERLEWOOD PRIMARY SCHOOL AND SUID-NATAL PRIMERE SKOOL. AND BACK.



LGKZNG27-2018-OCT

REGION: ALL

12.6 GAMALAKHE VIA MARGATE VIA IVUNGU/ST MICHAEL/SHELLY BEACH/IZOTSHA ROUTE DESCRIPTION:

FROM GAMALAKHE TOWNSHIP OUR TAXIS PROCEED ONTO LAMALIA STRAIGHT TO ST MICHAEL'S, TURN LEFT ONTO MARINE DRIVE, PAST SURF BAY, ESKOM, SHELLY BEACH AND BACK STILL USING MARINE DRIVE, TURN LEFT INTO MARGATE TOWN, TURN RIGHT ONTO ERASMUS ROAD, PROCEED TO WARSTKI DRIVE ONTO ROOSEVELDT STREET PICKING UP AND DROPPING OF PASSENGERS, PROCEED ONTO TEDDER STREET, ACROSS BOBBY LOCK AND BACK, USING THE SAME ROUTE AS MENTIONED - ABOVE BACK TO GAMALAKHE TOWNSHIP.STOPPING POINTS: MARGATE - GAMALKHE ASSOCIATION'S TAXIS PICK UP AND DROP OFF PASSENGERS FROM GAMALAKHE TOWNSHIP, INKULU, THEMBALIHLE, EMQOLOMBENI, ENSAMUWINI, QIMAABOUT, ESIGEDLENI, KWAXABA, ST MICHAELS, SHELLY BEACH, IVUNGU EZINYONINI, MANABA, ENKONGWENI, MARGATEIN TOWN, VILLAGE OF HAPPINESS, MARGATE PRIVATE HOSPITAL, MARGATE SPORT SCHOOL, MARGATE PRE-PRIMARY, MARGATE PRIMARY, SOUTH COAST ACADEMY, AND EZINSIMBINI, LUSTRE PLATING OR VIA ZOTSHA USING BUSHYVALE ROAD ZOTSHA, TURN RIGHT ONTO R39, IE SHELLY BEACH, JOIN MARINE DRIVE TO MARGATE.

9)



GAZETTE

LGKZNG27-2018-OCT

REGION: ALL

Application Number: APP0104269

3) Applicant: HM MPOFANA ID NO. 7201075434081

Association: GAMALAKHE TAXI OWNERS

ASSOCIATION

Existing Licence Holder: NOT APPLICABLE

ID NO. NOT APPLICABLE

Gazette Number: LGKZNG27-2018-OCT 2)

4) Applicant Address: P.O BOX 1486 MANABA BEACH 4276

6) **Existing Licence Holder Address:**

Operating Licence Number: NOTAVAILABLE

NOT APPLICABLE

Type of application: NEW OPERATING LICENCE

10) 1 X 0 (SEATED) + 0 (STANDING)

Vehicle Type: MINIBUS

11) Region: UGU-OGWINI

GAMALAKHE TO PORT SHEPSTONE VIA SHELLY BEACH ROUTE DESRIPTION: 12.1

FROM GAMALAKHE TOWNSHIP, OUR TAXIS PROCEED STRAIGHT TO ST MICHAELS USING KNOX GORE ROAD, TURN LEFT ONTO MARINE DRIVE, PROCEED TO R620, TURN RIGHT ONTO R012, TURN LEFT ONTO BAZLEY STREET, TURN RIGHT ONTO REYNOLD STREET, TURN LEFT ONTO DENNIS SHEPSTONE STREET AND BACK, TURN LEFT ONTO RYDER STREET, TURN LEFT ONTO BAZLEY STREET, TURN LEFT ONTO REYNOLD STREET, TURN LEFT ONTO MBANGO VALLEY AND BACK, TURN LEFT ONTO ALBERVILLE ROAD, TURN LEFT ONTO UMZIMKHULU SUGAR MILL ROAD /OLD DURBAN ROAD,TURN RIGHT ONTO N2 AND BACK TO R102, TURN LEFT ONTO MAIN HARDING THROUGH ESCOMBE STREET, TURN RIGHT ONTO REYNOLD STREET OR STRAIGHT TO AIKEN STREET, TURN RIGHT ONTO R102/ N2, TURN LEFT ONTO R620 BACK TO GAMALAKHE USING THE ROUTE MENTIONED ABOVE.

8)

STOPPING POINTS.

FROM GAMALAKHE TOWNSHIP, INKULU, EMQOLOMBENI, QINABOUT, ESIGEDLENI, KWAXABA AND THEMBELIHLE PICKING AND DROPPING OFF PASSENGERS IN THE FOLLOWING AREA:- ST MICHAELS, SURF BAY, MYOLA, BEAXH TERMINUS, DAWN VIEW, OLD MAC DONALD, SHELLY BEACH, DRIVE IN NASH SERVICE STATION, ESAVIDI TECHNICAL COLLEGE, ZEBRA-MBANGO VALLEY, OGWINI REGIONAL OFFICE, PICKS PAY, PORT SHEPSTONE PROVINCIAL HOSPITAL, PORT SHEPSTONE POST OFFICE SHOPRITE CHECKERS, O.K. FURNITURE STORE, PORT SHEPSTONE HIGH SCHOOL, PORT SHEPSTONE JUNIOR PRIMARY, PORT SHEPSTONE SENIOR PRIMARY, SUID-NATAL HOERSKOOL, SUID-NATAL PRIMERE SKOOL, PORT SHEPSTONE PRIMARY, PORT SHEPSTONE SECONDARY SCHOOL, JAI HINDU PRIMARY, R.A. ENGAR PRIMARY, MARBURG PRIMARY, MERLEWOOD PRIMARY, MERLEWOOD SECONDARY, MARBURG SECONDARY, MERLEWOOD PRIMARY AND MERLEWOOD PRE-PRIMARY SCHOOL. DECISION: APPROVED.



LGKZNG27-2018-OCT

REGION: ALL

12.2 GAMALAKHE TO PORT SHEPSTONE ROUTE DESCRIPTION:

FROM GAMALAKHE TOWNSHIP, TURN LEFT ONTO IZOTSHA/ OLD MAIN BUSHVALE ROAD, TURN RIGHT ONTO R102, TURN LEFT ONTO MAIN HARDING ROAD TO ESCOMBE STREET, TURN RIGHT ONTO AIKEN STREET, TURN LEFT ONTO REYNOLD STREET, TURN LEFT ONTO BAZLEY STREET, TURN RIGHT ONTO N2/R102, TURN LEFT ONTO R620, TURN LEFT ONTO MARINE DRIVE, TURN LEFT TO MARGATE TOWN, TURN RÍGHT ONTO ERASMUS RÓAD, PROCEED ONTO WARTSKI DRIVE, PROCEED TO ROOSEVELDT ROAD, TURN LEFT ONTO TEDDER ROAD AND BACK, TURN LEFT ONTO BOBBY LOCK ROAD, TURN ONTO LOUIS BOTH AVENUE, TURN LEFT ONTO LINKS ROAD, PROCEED TO BOBBY LOCK ROAD, AND TURN RIGHT ONTO BUSHVALE ROAD OR FROM BOBBY LOCK ROAD TURN RIGHT TO LINKS ROAD, TURN LEFT TO TEDDER ROAD, PROCEED TO ALEXANDER ROAD, TURN LEFT ONTO BUSHVALE ROAD TO GAMALAKHE OR BACK TO PORT SHEPSTONE. STOPPING POINTS: PICK UP AND DROP OF PASSENGERS FROM THE FOLLOWING AREAS:- GAMALAKHE TOWNSHIP, INKULU, QINABOUT, ESIGEDLENI, KWAXABA, EMQOLOMBENI, MARBURG, PORT SHEPSTONE TOWN, ZEBRA / MBANGO VALLEY, OGWINI REGIONAL OFFICE, NASH SERVICE STATION, PORT SHEPSTONE / ESAVIDI TECHNICAL COLLEGE, PORT SHEPSTONE HOSPITAL, PICK 'N PAY, PORT SHEPSTONE POST OFFICE, O.K. FURNITURE, SHOPRITE CHECKERS, OLD MAC DONALD, DAWN VIEW, BEACH TERMINUS, MYOLA SURF BAY, ST MICHAEL'S SHELLY BEACH, ESKOM, IVUNGU, IKOMITI EZINYONINI, MANABA FEDERATED TIMBERS, BP GARAGE, ENGINE GARAGE, SPAR SUPERMARKET, MANABA, ENKONGWENI, MARGATE TOWN, CHECKERS, SHOPRITE TOWN, CHECKERS, SHOPRITE CHECKERS, CHECKERS, MARGATE POLICE STATION, PICK IN PAY, VILLAGE OF HAPPINESS, MARGATE SPORTS SCHOOL, MARGATE PROVINCIAL HOSPITAL, MARGATE PRE-PRIMARY, MARGATE PRIMARY, MARGATE AIRPORT, SOUTH COAST ACADEMY, KWAGXAGXA, EZINSIMBINI/ LUSTRE PLATING, KWAMALANDELA, MARGATE EXTENSION 3&7.

12.3 GAMAI AKHE TO PORT SHEPSTONE VIA IZOTSHA

FROM GAMALAKHE TOWNSHIP PROCEED TO LAMALIA, TURN LEFT ONTO IZOTSHA/ BUSHVALE ROAD, PROCEED TO MARBURG, TURN LEFT ONTO HARDING ROAD/ N2 AND BACK, TURN LEFT ONTO UMZIMKHULU SUGAR MILL ROAD, TURN RIGHT ONTO ALBERSVILLE ROAD, TURN RIGHT ONTO MBANGO VALLEY ROAD AND BACK, TURN RIGHT ONTO ALBERSVILLE ROAD, PROCEED ONTO REYNOLD STREET, TURN RIGHT ONTO DENNIS PORT SHEPSTONE STREET, PROCEED TO MARINE DRIVE AND BACK, TURN RIGHT ONTO REYNOLD STREET, TURN LEFT ONTO BAZLEY STREET, TURN LEFT ONTO R102, TURN LEFT ONTO R102, TURN LEFT ONTO AIKEN STREET AND TURN LEFT ONTO ESCOMBE STREET AND BACK TO GAMALAKHE. STOPPING POINTS: GAMALAKHE - MARGATE TAXI OWNERS ASSOCIATION'S TAXIS TRANSPORT PASSENGERS FROM GAMALAKHE TOWNSHIP, IMKULU, QINABOUT, ESIGEDLENI, EMQOLOMBENIAND THEMBALIHLE FULL OF PASSENGERS PICKING AND DROPPING OF PASSENGERS IN THE FOLLOWING AREA: IZOTSHA, EMNQAMULEZWENI, SKOGHEIM, MARBURG BATES AND PORT SHEPSTONE TOWN, PICK AND DROP OFF LEARNERS AT MARBURG SECONDARY, MELERWOOD SECONDARY, MERLEYWOOD PRIMARY, MERLEWOOD PRE-PRIMARY MARBURG PRIMARY, R.A ENGAR PRIMARY, PORT SHEPSTONE PRIMARY, JAI HINDU PRIMARY, PORT SHEPSTONE SECONDARY, PORT SHEPSTONE JUNIOR AND SENIOR PRIMARY, SUID-NATAL HOERSKOOL. PORT SHEPSTONE PROVINCIAL HOSPITAL, PORT SHEPSTONE HIGH SCHOOL, PICK 'N PAY, PORT SHEPSTONE POST OFFICE, O.K. FURNITURE, SHOPRITE CHECKERS AND BACK TO GAMALAKHE TOWNSHIP.



LGKZNG27-2018-OCT

REGION: ALL

12.4 GAMALAKHE VIA MARGATE TO PORT SHEPSTONE ROUTE DESCRIPTION

MARGATE - GAMALAKHE TAXI OWNERS ASSOCIATION TAXIS FROM THEIR PICK UP POINT IN MARGATE TOWN PICK UP PASSENGERS FROM MARGATE USING MARINE DRIVE, TURN RIGHT ONTO ERAMUS ROAD, PROCEED TO WARSTKI DRIVE, ROOSEVELDT STREET, TURN RIGHT ONTO ALEXANDER ROAD, TURN RIGHT ONTO TEDDER STREET, PROCEED TO LOUIS BOTHA AVENUE, LINKS ROAD, BOBBY LOCK AND BACK TO PETER ROAD, PROCEED TO ROOSEVELDT STREET, WARSTKI DRIVE, TURN LEFT ONTO R620, PROCEED TO MARINE DRIVE, TURN RIGHT ONTO R102, TURN LEFT ONTO BAZLEY STREET TURN RIGHT ONTO CONNER STREET, TURN LEFT ONTO REYNOLD STREET, TURN LEFT ONTO DENNIS SHEPSTONE STREET, AND BACK TO RYDER STREET, TURN RIGHT ONTO ESCOMBE STREET, TURN LEFT ONTO ROBINSON STREET. TURN LEFT ONTO REYNOLD STREET. TURN LEFT ONTO MBANUO VALLEY ROAD AND BACK, TURN LEFT ONTO ALBERSVILLE ROAD, TURN LEFT ONTO UMZIMKHULU/OLD DURBAN ROAD, TURN RIGHT ONTO N2 AND BACK. TURN LEFT ONTO MAIN HARDING ROAD, PROCEED TO ESCOMBE STREET, RETURN TO MARGATE USING THE SAME ROUTE AS MENTIONED ABOVE. STOPPING POINTS: OUR TAXIS FROM OUR PICK UP POINTS IN MARGATE PICK UP AND DROP OFF PASSENGERS FROM THE FOLLOWING AREAS: CHECKERS, PRIDE AND PRIDE, MARGATE TOWN, MARGATE POLICE STATION, PICK 'N PAY, SHOPRITE CHECKERS, MARGATE SPORTS SCHOOL MARGATE PRE - PRIMARY, VILLAGE OF HAPPINESS, MARGATE PRIVATE HOSPITAL, EXTENSION 3&7 MARGATE AIRPORT, EZIMSIMBINI, /LUSTRE PLATINU, KWAMALANDELA, KWAGXAGXA, SOUTH COAST ACADEMY, ENKONGWENI, MANABA, EZINYOWINI, KOMITI, ST MICHAEL'S, SURF BAY, ESKOM, SHELLY BEACH, MYOLA, BEACH TERMINUS, DRIVE INN, DAWN VIEWOLD MAC DONALD, NASH SERVICE STATION, PORT SHEPSTONE/ESYIDI TECHNICAL COLLEGE, DUWINI REGIONAL OFFICE, OSLO BEACH, /ZEBRA/ UMBAUGO VALLEY, PICK N'PAY, PORT SHEPSTONE HIGH SCHOOL, PORT SHEPSTONE PROVINCIAL HOSPITAL, PORT SHEPSTONE JUNIOR PRIMARY, PORT SHEPSTONE SENIOR PRIMARY, SUID NATAL HOER SKOOL, PORT SHEPSTONE SENIOR PRIMARY, PORT SHEPSTONE PRIMARY, PORT SHEPSTONE SECONDARY, JAIHINDU, MARBURG PRIMARY, MERLERWOOD PRIMARY, MERLEWOOD PRE/PRIMARY, MERLEWOOD SECONDARY, MARBURG SECONDARY, AND BACK TO MARGATE USING THE ABOVE MENTIONED ROUTE. DECISION: APPROVED.

12.5 GAMALAKHE TO MARGATE.

FROM GAMALAKHE TAXI RANK, TURN RIGHT INTO BUSHVALE ROAD, TURN LEFT INTO BOBBY LOCK, TURN RIGHT INTO TEDDER ROAD AND BACK, TURN LEFT ONTO LOUIS BOTHA AVENUE, TURN RIGHT INTO BOBBY LOCK, TURN, RIGHT ONTO LINKS ROAD, TURN RIGHT ONTO ROOSEVELDT ROAD, PASS SEASLOPES, PROCEED TO WARTSKI DRIVE, THROUGH ERASMUS ROAD, TURN RIGHT ONTO MARINE DRIVE, PROCEED TO R620 THROUGH TO MARINE DRIVE, TURN RIGHT ONTO R102, TURN LEFT ONTO BAZLEY STREET, TURN LEFT ONTO REYNOLD STREET, TURN LEFT ONTO DENNIS SHEPSTONE STREET AND BACK, TURN LEFT ONTO RYDER STREET, TURN RIGHT ONTO ESCOMBE STREET, TURN LEFT ONTO REYNOLD, TURN LEFT ONTO MBANGO VALLEY ROAD AND BACK TO ALBERSVILLE ROAD, TURN LEFT ONTO UMZIMKHULU SUGAR MILL ROAD PROCEED TO MARBURG, TURN RIGHT ONTO R102 AND BACK, TURN LEFT ONTO MAIN HARDING ROAD OR PROCEED TO R102 AND BACK TO PORT SHEPSTONE.

STOPPING POINTS.

FROM GAMALAKHE TOWNSHIP, INKULU, QINABOUT, ESIGEDLENI, EMQOLOMBENI, ESIKHALENI, THEMBALIHLE AND KWAXABA TO MARGATE, PICKING UP AND DROPPING OFF PASSENGERS IN THE FOLLOWING AREA: MARGATE EXTENSION 3&7, EZINSIMBI/ LUSTRE PLATING, MARGATE PRIVATE HOSPITAL MARGATE SPORT SCHOOL, MARGATE PRE-PRIMARY SCHOOL, MARGATE PRIMARY SCHOOL, SOUTH COAST ACADEMY, MARGATE POLICE STATION, VILLAGE OF HAPPINESS, CHECKERS, PICK N PAY, SHOPRITE CHECKERS, KWAMALANDELA, KWAGXAGXA, ENKONGWENI, MANABA, EZINYONINI, IVUNGU, IKOMITI ST MICHAEL'S SURF BAY, SHELLY BEACH, MYOLA BEACH TERMINUS, OLD MAC DONALD, DRIVE-IN, DAWN VIEW, NASH SERVICE STATION, PORT SHEPSTONE / ESAVIDI TECHNICAL COLLEGE, OGWINI REGIONAL OFFICE, OSLO BEACH, ZEBRA/MBANGO VALLEY, PICK 'N PAY, PORT SHEPSTONE PROVINCIAL HOSPITAL, PORT SHEPSTONE POST OFFICE, SHOPRITE CHECKERS IN PORT SHEPSTONE TOWN, PORT SHEPSTONE HIGH SCHOOL, PORT SHEPSTONE JUNIOR PRIMARY SCHOOL, PORT SHEPSTONE SENIOR PRIMARY, SUID-NATAL HOERSKOOL, PORT SHEPSTONE PRIMARY SCHOOL, PORT SHEPSTONE SECONDARY SCHOOL, JAIHINDU PRIMARY SCHOOL, MARBURG PRIMARY SCHOOL, R.A ENGAR PRIMARY SCHOOL, MERLEWOOD SECONDARY SCHOOL, MERLEWOOD PRIMARY SCHOOL AND SUID-NATAL PRIMERE SKOOL. AND BACK.



LGKZNG27-2018-OCT

REGION: ALL

12.6 GAMALAKHE VIA MARGATE VIA IVUNGU/ST MICHAEL/SHELLY BEACH/IZOTSHA ROUTE DESCRIPTION:

FROM GAMALAKHE TOWNSHIP OUR TAXIS PROCEED ONTO LAMALIA STRAIGHT TO ST MICHAEL'S, TURN LEFT ONTO MARINE DRIVE, PAST SURF BAY, ESKOM, SHELLY BEACH AND BACK STILL USING MARINE DRIVE, TURN LEFT INTO MARGATE TOWN, TURN RIGHT ONTO ERASMUS ROAD, PROCEED TO WARSTKI DRIVE ONTO ROOSEVELDT STREET PICKING UP AND DROPPING OF PASSENGERS, PROCEED ONTO TEDDER STREET, ACROSS BOBBY LOCK AND BACK, USING THE SAME ROUTE AS MENTIONED - ABOVE BACK TO GAMALAKHE TOWNSHIP.STOPPING POINTS: MARGATE - GAMALKHE ASSOCIATION'S TAXIS PICK UP AND DROP OFF PASSENGERS FROM GAMALAKHE TOWNSHIP, INKULU, THEMBALIHLE, EMQOLOMBENI, ENSAMUWINI, QIMAABOUT, ESIGEDLENI, KWAXABA, ST MICHAELS, SHELLY BEACH, IVUNGU EZINYONINI, MANABA, ENKONGWENI, MARGATEIN TOWN, VILLAGE OF HAPPINESS, MARGATE PRIVATE HOSPITAL, MARGATE SPORT SCHOOL, MARGATE PRE-PRIMARY, MARGATE PRIMARY, SOUTH COAST ACADEMY, AND EZINSIMBINI, LUSTRE PLATING OR VIA ZOTSHA USING BUSHYVALE ROAD ZOTSHA, TURN RIGHT ONTO R39, IE SHELLY BEACH, JOIN MARINE DRIVE TO MARGATE.



LGKZNG27-2018-OCT

REGION: ALL

1) Application Number: APP0104270

 Applicant: HM MPOFANA ID NO. 7201075434081

Association: GAMALAKHE TAXI OWNERS

ASSOCIATION

5) Existing Licence Holder: NOT APPLICABLE

ID NO. NOT APPLICABLE

2) Gazette Number: LGKZNG27-2018-OCT

4) Applicant Address: P.O BOX 1486 MANABA BEACH 4276

6) Existing Licence Holder Address:

Operating Licence Number: NOTAVAILABLE

NOT APPLICABLE

7) Type of application: NEW OPERATING LICENCE

10) 1 X 15 (SEATED) + 0 (STANDING)

9) Vehicle Type: MINIBUS

11) Region: UGU-OGWINI

12.1 GAMALAKHE TO PORT SHEPSTONE VIA SHELLY BEACH ROUTE DESRIPTION:

FROM GAMALAKHE TOWNSHIP, OUR TAXIS PROCEED STRAIGHT TO ST MICHAELS USING KNOX GORE ROAD, TURN LEFT ONTO MARINE DRIVE, PROCEED TO R620, TURN RIGHT ONTO R012, TURN LEFT ONTO BAZLEY STREET, TURN RIGHT ONTO REYNOLD STREET, TURN LEFT ONTO DENNIS SHEPSTONE STREET AND BACK, TURN LEFT ONTO RYDER STREET, TURN LEFT ONTO BAZLEY STREET, TURN LEFT ONTO REYNOLD STREET, TURN LEFT ONTO MBANGO VALLEY AND BACK, TURN LEFT ONTO ALBERVILLE ROAD, TURN LEFT ONTO UMZIMKHULU SUGAR MILL ROAD /OLD DURBAN ROAD, TURN RIGHT ONTO N2 AND BACK TO R102, TURN LEFT ONTO MAIN HARDING THROUGH ESCOMBE STREET, TURN RIGHT ONTO REYNOLD STREET OR STRAIGHT TO AIKEN STREET, TURN RIGHT ONTO R102/N2,TURN LEFT ONTO R620 BACK TO GAMALAKHE USING THE ROUTE MENTIONED ABOVE.

8)

STOPPING POINTS.

FROM GAMALAKHE TOWNSHIP, INKULU, EMQOLOMBENI, QINABOUT, ESIGEDLENI, KWAXABA AND THEMBELIHLE PICKING AND DROPPING OFF PASSENGERS IN THE FOLLOWING AREA:- ST MICHAELS, SURF BAY, MYOLA, BEAXH TERMINUS, DAWN VIEW, OLD MAC DONALD, SHELLY BEACH, DRIVE IN NASH SERVICE STATION, ESAVIDI TECHNICAL COLLEGE, ZEBRA-MBANGO VALLEY, OGWINI REGIONAL OFFICE, PICKS PAY, PORT SHEPSTONE PROVINCIAL HOSPITAL, PORT SHEPSTONE POST OFFICE SHOPRITE CHECKERS, O.K. FURNITURE STORE, PORT SHEPSTONE HIGH SCHOOL, PORT SHEPSTONE JUNIOR PRIMARY, PORT SHEPSTONE SENIOR PRIMARY, SUID-NATAL HOERSKOOL, SUID-NATAL PRIMERE SKOOL, PORT SHEPSTONE PRIMARY, PORT SHEPSTONE SECONDARY SCHOOL, JAI HINDU PRIMARY, R.A. ENGAR PRIMARY, MARBURG PRIMARY, MERLEWOOD PRIMARY, MERLEWOOD SECONDARY, MARBURG SECONDARY, MERLEWOOD PRE-PRIMARY SCHOOL. DECISION: APPROVED.



LGKZNG27-2018-OCT

REGION: ALL

12.2 GAMALAKHE TO PORT SHEPSTONE ROUTE DESCRIPTION:

FROM GAMALAKHE TOWNSHIP, TURN LEFT ONTO IZOTSHA/ OLD MAIN BUSHVALE ROAD, TURN RIGHT ONTO R102, TURN LEFT ONTO MAIN HARDING ROAD TO ESCOMBE STREET, TURN RIGHT ONTO AIKEN STREET, TURN LEFT ONTO REYNOLD STREET, TURN LEFT ONTO BAZLEY STREET, TURN RIGHT ONTO N2/R102, TURN LEFT ONTO R620, TURN LEFT ONTO MARINE DRIVE, TURN LEFT TO MARGATE TOWN, TURN RÍGHT ONTO ERASMUS RÓAD, PROCEED ONTO WARTSKI DRIVE, PROCEED TO ROOSEVELDT ROAD, TURN LEFT ONTO TEDDER ROAD AND BACK, TURN LEFT ONTO BOBBY LOCK ROAD, TURN ONTO LOUIS BOTH AVENUE, TURN LEFT ONTO LINKS ROAD, PROCEED TO BOBBY LOCK ROAD, AND TURN RIGHT ONTO BUSHVALE ROAD OR FROM BOBBY LOCK ROAD TURN RIGHT TO LINKS ROAD, TURN LEFT TO TEDDER ROAD, PROCEED TO ALEXANDER ROAD, TURN LEFT ONTO BUSHVALE ROAD TO GAMALAKHE OR BACK TO PORT SHEPSTONE. STOPPING POINTS: PICK UP AND DROP OF PASSENGERS FROM THE FOLLOWING AREAS:- GAMALAKHE TOWNSHIP, INKULU, QINABOUT, ESIGEDLENI, KWAXABA, EMQOLOMBENI, MARBURG, PORT SHEPSTONE TOWN, ZEBRA / MBANGO VALLEY, OGWINI REGIONAL OFFICE, NASH SERVICE STATION, PORT SHEPSTONE / ESAVIDI TECHNICAL COLLEGE, PORT SHEPSTONE HOSPITAL, PICK 'N PAY, PORT SHEPSTONE POST OFFICE, O.K. FURNITURE, SHOPRITE CHECKERS, OLD MAC DONALD, DAWN VIEW, BEACH TERMINUS, MYOLA SURF BAY, ST MICHAEL'S SHELLY BEACH, ESKOM, IVUNGU, IKOMITI EZINYONINI, MANABA FEDERATED TIMBERS, BP GARAGE, ENGINE GARAGE, SPAR SUPERMARKET, MANABA, ENKONGWENI, MARGATE TOWN, CHECKERS, SHOPRITE TOWN, CHECKERS, SHOPRITE CHECKERS, CHECKERS, MARGATE POLICE STATION, PICK IN PAY, VILLAGE OF HAPPINESS, MARGATE SPORTS SCHOOL, MARGATE PROVINCIAL HOSPITAL, MARGATE PRE-PRIMARY, MARGATE PRIMARY, MARGATE AIRPORT, SOUTH COAST ACADEMY, KWAGXAGXA, EZINSIMBINI/ LUSTRE PLATING, KWAMALANDELA, MARGATE EXTENSION 3&7.

12.3 GAMAI AKHE TO PORT SHEPSTONE VIA IZOTSHA

FROM GAMALAKHE TOWNSHIP PROCEED TO LAMALIA, TURN LEFT ONTO IZOTSHA/ BUSHVALE ROAD, PROCEED TO MARBURG, TURN LEFT ONTO HARDING ROAD/ N2 AND BACK, TURN LEFT ONTO UMZIMKHULU SUGAR MILL ROAD, TURN RIGHT ONTO ALBERSVILLE ROAD, TURN RIGHT ONTO MBANGO VALLEY ROAD AND BACK, TURN RIGHT ONTO ALBERSVILLE ROAD, PROCEED ONTO REYNOLD STREET, TURN RIGHT ONTO DENNIS PORT SHEPSTONE STREET, PROCEED TO MARINE DRIVE AND BACK, TURN RIGHT ONTO REYNOLD STREET, TURN LEFT ONTO BAZLEY STREET, TURN LEFT ONTO R102, TURN LEFT ONTO R102, TURN LEFT ONTO AIKEN STREET AND TURN LEFT ONTO ESCOMBE STREET AND BACK TO GAMALAKHE. STOPPING POINTS: GAMALAKHE - MARGATE TAXI OWNERS ASSOCIATION'S TAXIS TRANSPORT PASSENGERS FROM GAMALAKHE TOWNSHIP, IMKULU, QINABOUT, ESIGEDLENI, EMQOLOMBENIAND THEMBALIHLE FULL OF PASSENGERS PICKING AND DROPPING OF PASSENGERS IN THE FOLLOWING AREA: IZOTSHA, EMNQAMULEZWENI, SKOGHEIM, MARBURG BATES AND PORT SHEPSTONE TOWN, PICK AND DROP OFF LEARNERS AT MARBURG SECONDARY, MELERWOOD SECONDARY, MERLEYWOOD PRIMARY, MERLEWOOD PRE-PRIMARY MARBURG PRIMARY, R.A ENGAR PRIMARY, PORT SHEPSTONE PRIMARY, JAI HINDU PRIMARY, PORT SHEPSTONE SECONDARY, PORT SHEPSTONE JUNIOR AND SENIOR PRIMARY, SUID-NATAL HOERSKOOL. PORT SHEPSTONE PROVINCIAL HOSPITAL, PORT SHEPSTONE HIGH SCHOOL, PICK 'N PAY, PORT SHEPSTONE POST OFFICE, O.K. FURNITURE, SHOPRITE CHECKERS AND BACK TO GAMALAKHE TOWNSHIP.



LGKZNG27-2018-OCT

REGION: ALL

12.4 GAMALAKHE VIA MARGATE TO PORT SHEPSTONE ROUTE DESCRIPTION

MARGATE - GAMALAKHE TAXI OWNERS ASSOCIATION TAXIS FROM THEIR PICK UP POINT IN MARGATE TOWN PICK UP PASSENGERS FROM MARGATE USING MARINE DRIVE, TURN RIGHT ONTO ERAMUS ROAD, PROCEED TO WARSTKI DRIVE, ROOSEVELDT STREET, TURN RIGHT ONTO ALEXANDER ROAD, TURN RIGHT ONTO TEDDER STREET, PROCEED TO LOUIS BOTHA AVENUE, LINKS ROAD, BOBBY LOCK AND BACK TO PETER ROAD, PROCEED TO ROOSEVELDT STREET, WARSTKI DRIVE, TURN LEFT ONTO R620, PROCEED TO MARINE DRIVE, TURN RIGHT ONTO R102, TURN LEFT ONTO BAZLEY STREET TURN RIGHT ONTO CONNER STREET, TURN LEFT ONTO REYNOLD STREET, TURN LEFT ONTO DENNIS SHEPSTONE STREET, AND BACK TO RYDER STREET, TURN RIGHT ONTO ESCOMBE STREET, TURN LEFT ONTO ROBINSON STREET, TURN LEFT ONTO REYNOLD STREET, TURN LEFT ONTO MBANUO VALLEY ROAD AND BACK, TURN LEFT ONTO ALBERSVILLE ROAD, TURN LEFT ONTO UMZIMKHULU/OLD DURBAN ROAD, TURN RIGHT ONTO N2 AND BACK. TURN LEFT ONTO MAIN HARDING ROAD, PROCEED TO ESCOMBE STREET, RETURN TO MARGATE USING THE SAME ROUTE AS MENTIONED ABOVE. STOPPING POINTS: OUR TAXIS FROM OUR PICK UP POINTS IN MARGATE PICK UP AND DROP OFF PASSENGERS FROM THE FOLLOWING AREAS: CHECKERS, PRIDE AND PRIDE, MARGATE TOWN, MARGATE POLICE STATION, PICK 'N PAY, SHOPRITE CHECKERS, MARGATE SPORTS SCHOOL MARGATE PRE - PRIMARY, VILLAGE OF HAPPINESS, MARGATE PRIVATE HOSPITAL, EXTENSION 3&7 MARGATE AIRPORT, EZIMSIMBINI, /LUSTRE PLATINU, KWAMALANDELA, KWAGXAGXA, SOUTH COAST ACADEMY, ENKONGWENI, MANABA, EZINYOWINI, KOMITI, ST MICHAEL'S, SURF BAY, ESKOM, SHELLY BEACH, MYOLA, BEACH TERMINUS, DRIVE INN, DAWN VIEWOLD MAC DONALD, NASH SERVICE STATION, PORT SHEPSTONE/ESYIDI TECHNICAL COLLEGE, DUWINI REGIONAL OFFICE, OSLO BEACH, /ZEBRA/ UMBAUGO VALLEY, PICK N'PAY, PORT SHEPSTONE HIGH SCHOOL, PORT SHEPSTONE PROVINCIAL HOSPITAL, PORT SHEPSTONE JUNIOR PRIMARY, PORT SHEPSTONE SENIOR PRIMARY, SUID NATAL HOER SKOOL, PORT SHEPSTONE SENIOR PRIMARY, PORT SHEPSTONE PRIMARY, PORT SHEPSTONE SECONDARY, JAIHINDU, MARBURG PRIMARY, MERLERWOOD PRIMARY, MERLEWOOD PRE/PRIMARY, MERLEWOOD SECONDARY, MARBURG SECONDARY, AND BACK TO MARGATE USING THE ABOVE MENTIONED ROUTE. DECISION: APPROVED.

12.5 GAMALAKHE TO MARGATE.

FROM GAMALAKHE TAXI RANK, TURN RIGHT INTO BUSHVALE ROAD, TURN LEFT INTO BOBBY LOCK, TURN RIGHT INTO TEDDER ROAD AND BACK, TURN LEFT ONTO LOUIS BOTHA AVENUE, TURN RIGHT INTO BOBBY LOCK, TURN, RIGHT ONTO LINKS ROAD, TURN RIGHT ONTO ROOSEVELDT ROAD, PASS SEASLOPES, PROCEED TO WARTSKI DRIVE, THROUGH ERASMUS ROAD, TURN RIGHT ONTO MARINE DRIVE, PROCEED TO R620 THROUGH TO MARINE DRIVE, TURN RIGHT ONTO R102, TURN LEFT ONTO BAZLEY STREET, TURN LEFT ONTO REYNOLD STREET, TURN LEFT ONTO DENNIS SHEPSTONE STREET AND BACK, TURN LEFT ONTO RYDER STREET, TURN RIGHT ONTO ESCOMBE STREET, TURN LEFT ONTO REYNOLD, TURN LEFT ONTO MBANGO VALLEY ROAD AND BACK TO ALBERSVILLE ROAD, TURN LEFT ONTO UMZIMKHULU SUGAR MILL ROAD PROCEED TO MARBURG, TURN RIGHT ONTO R102 AND BACK, TURN LEFT ONTO MAIN HARDING ROAD OR PROCEED TO R102 AND BACK TO PORT SHEPSTONE.

STOPPING POINTS.

FROM GAMALAKHE TOWNSHIP, INKULU, QINABOUT, ESIGEDLENI, EMQOLOMBENI, ESIKHALENI, THEMBALIHLE AND KWAXABA TO MARGATE, PICKING UP AND DROPPING OFF PASSENGERS IN THE FOLLOWING AREA: MARGATE EXTENSION 3&7, EZINSIMBI/ LUSTRE PLATING, MARGATE PRIVATE HOSPITAL MARGATE SPORT SCHOOL, MARGATE PRE-PRIMARY SCHOOL, MARGATE PRIMARY SCHOOL, SOUTH COAST ACADEMY, MARGATE POLICE STATION, VILLAGE OF HAPPINESS, CHECKERS, PICK N PAY, SHOPRITE CHECKERS, KWAMALANDELA, KWAGXAGXA, ENKONGWENI, MANABA, EZINYONINI, IVUNGU, IKOMITI ST MICHAEL'S SURF BAY, SHELLY BEACH, MYOLA BEACH TERMINUS, OLD MAC DONALD, DRIVE-IN, DAWN VIEW, NASH SERVICE STATION, PORT SHEPSTONE / ESAVIDI TECHNICAL COLLEGE, OGWINI REGIONAL OFFICE, OSLO BEACH, ZEBRA/MBANGO VALLEY, PICK 'N PAY, PORT SHEPSTONE PROVINCIAL HOSPITAL, PORT SHEPSTONE POST OFFICE, SHOPRITE CHECKERS IN PORT SHEPSTONE TOWN, PORT SHEPSTONE HIGH SCHOOL, PORT SHEPSTONE JUNIOR PRIMARY SCHOOL, PORT SHEPSTONE SENIOR PRIMARY, SUID-NATAL HOERSKOOL, PORT SHEPSTONE PRIMARY SCHOOL, PORT SHEPSTONE SECONDARY SCHOOL, JAIHINDU PRIMARY SCHOOL, MARBURG PRIMARY SCHOOL, R.A ENGAR PRIMARY SCHOOL, MERLEWOOD SECONDARY SCHOOL, MERLEWOOD PRIMARY SCHOOL AND SUID-NATAL PRIMERE SKOOL. AND BACK.



LGKZNG27-2018-OCT

REGION: ALL

12.6 GAMALAKHE VIA MARGATE VIA IVUNGU/ST MICHAEL/SHELLY BEACH/IZOTSHA ROUTE DESCRIPTION:

FROM GAMALAKHE TOWNSHIP OUR TAXIS PROCEED ONTO LAMALIA STRAIGHT TO ST MICHAEL'S, TURN LEFT ONTO MARINE DRIVE, PAST SURF BAY, ESKOM, SHELLY BEACH AND BACK STILL USING MARINE DRIVE, TURN LEFT INTO MARGATE TOWN, TURN RIGHT ONTO ERASMUS ROAD, PROCEED TO WARSTKI DRIVE ONTO ROOSEVELDT STREET PICKING UP AND DROPPING OF PASSENGERS, PROCEED ONTO TEDDER STREET, ACROSS BOBBY LOCK AND BACK, USING THE SAME ROUTE AS MENTIONED - ABOVE BACK TO GAMALAKHE TOWNSHIP.STOPPING POINTS: MARGATE - GAMALKHE ASSOCIATION'S TAXIS PICK UP AND DROP OFF PASSENGERS FROM GAMALAKHE TOWNSHIP, INKULU, THEMBALIHLE, EMQOLOMBENI, ENSAMUWINI, QIMAABOUT, ESIGEDLENI, KWAXABA, ST MICHAELS, SHELLY BEACH, IVUNGU EZINYONINI, MANABA, ENKONGWENI, MARGATEIN TOWN, VILLAGE OF HAPPINESS, MARGATE PRIVATE HOSPITAL, MARGATE SPORT SCHOOL, MARGATE PRE-PRIMARY, MARGATE PRIMARY, SOUTH COAST ACADEMY, AND EZINSIMBINI, LUSTRE PLATING OR VIA ZOTSHA USING BUSHYVALE ROAD ZOTSHA, TURN RIGHT ONTO R39, IE SHELLY BEACH, JOIN MARINE DRIVE TO MARGATE.



LGKZNG27-2018-OCT

REGION: ALL

| | | | REGION: ALL |
|------|--|-----------------------|--|
| 1) | Application Number: APP0104272 | | Gazette Number: LGKZNG27-2018-OCT |
| 3) | Applicant: SK GWALA ID NO. 7906155881080 Association: SIQALOKUHLE TAXI ASSOCIATION | 4) | Applicant Address: P O BOX 1993 TONGAAT KWA-ZULU NATAL 4400 |
| 5) | Existing Licence Holder: NOT APPLICABLE ID NO. NOT APPLICABLE | | Existing Licence Holder Address: NOT APPLICABLE |
| 7) | Type of application: NEW OPERATING LICENCE | | Operating Licence Number: NOTAVAILABLE |
| 9) | Vehicle Type: MINIBUS | 10) | 1 X 15 (SEATED) + 0 (STANDING) |
| 11) | Region: ILEMBE | | |
| 12.1 | TONGAAT TAXI RANK TO EMPANGENI | | |
| | TONGAAT TAXI RANK ON MARKET LANE TURN LEFT FELIXTON TO R34 TURN LEFT AND PROCEED TO TH SUPERMARKET AND RETURN ALONG THE SAME RC | HE EN | IPANGENI TAXI RANK NEAR BOXER |
| 12.2 | FROM TONGAAT TAXI RANK ON MARKET LANE TO F R614,TURN RIGHT INTO KWAMAZIBUKO, PASS QINIS BRIDGE PASS UMVOTI AND PROCEED TO KWA-MAP SAME ROUTE. | SANI I | HIGH SCHOOL PROCEED INTO CROSS THE |
| 12.3 | FROM TONGAAT TAXI RANK ON MARKET LANE TURI SOUTH ON THE N2 TURN WEST ON N3 TAKE CHURC ALONG CHURCH STREET RIGHT INTO EAST STREET PIETERMARITZ STREET TAXI RANK, LEFT INTO CHU ROUTE. | CH ST T, LEF | REET OFF- RAMP INTO PIETÉRMARITZBURG T INTO PIETERMARITZ STREET (M80) TO |
| 12.4 | FROM BHAMSHELA TO TONGAAT FROM TAXI RANK TO R614,PASS NSUZE POLICE STA QINISANI SCHOOL UP TO FAIRBREEZE ROBOT,TURI MAIN ROAD, TURN RIGHT INTO MARKET LANE TO TO | N RIG | HT INTO R102 PROCEED TO TONGAAT WITH |
| 12.5 | FROM TONGAAT TO STANGER FROM TONGAAT TAXI RANK ON MARKET LANE, TURI CHIEF ALBERT LUTHULI STREET, TURN RIGHT INTO TAXI RANK NEAR CHECKERS SHOPPING CENTRE AI ALONG THE SAME ROUTE. | BALC | COM STREET AND PROCEED TO STANGER |
| 12.6 | FROM TONGAAT TAXI RANK ON MARKET LANE TURI NOORDSBURG ROAD,R614,PASS NEWTOWN, SBHUI GREY, MSENGENI TO WEWE TAXI RANK, RETURN TO | DU, F | LYING LOTUS DEPOT, MAZIBUKO, MARY |
| 12.7 | FROM TONGAAT TAXI RANK ON MARKET LANE TURI WATSON HIGHWAY (M43) TURN LEFT ON LEO BOYD (M4),LEFT INTO COMPENSATION BEACH ROAD TO D RANK ALONG COMPENSATION BEACH ROAD RIGHT ACROSS N2 LEFT INTO R102 TO MAIN ROAD TONGG RANK | HIGH PRIEF INTC | HWAY (M4) TURN RIGHT INTO BALLITO DRIVE ONTEIN TAXI RANK .FROM DRIEFONTEIN TAXI DHAWKINS ROAD BALLITO DRIVE (M4) |
| 12.8 | tongaat to la mercy FROM TONGAAT TAXI RANK ON MARKET LANE TURI HIGHWAY (M43)RIGHT AT GENAZZANO ROAD, LEFT ROAD TO RANK AT LA MERCY, RETURN ALONG THE | AT D | OLPHIN AVENUE, LEFT AT SOUTH BEACH |
| 12.9 | FROM TONGAAT TO BHAMSHELA | | |
| | ON MARKET LANE TURN LEFT AT ROBOT TO R102 N ROAD AND PROCEED TO BHAMSHELA TAXI RANK. | MAIN F | ROAD TURN LEFT R614 TAKE NOORDSBURG |



LGKZNG27-2018-OCT

REGION: ALL

| | REGION: ALL | | | |
|-------|--|--|--|--|
| 12.10 | TONGAAT TO CHIBINI | | | |
| | FROM TONGAAT TAXI RANK ON MARKET LANE TURN LEFT INTO R102 MAIN ROAD TURN LEFT INTO NOODSBURG ROAD (R614),PASS BHAMSHELA TAXI RANK TURN RIGHT PASS DEDA SCHOOL AND PROCEED TO THE CHIBINI TAXI RANK AND RETURN ALONG THE SAME ROUTE. | | | |
| 12.11 | CHIBINI TO TONGAAT | | | |
| | FROM CHIBINI TAXI RANK PASS QALAKAHLE HIGH SCHOOL VIA NAMBITHANE PASS BHAMSHELA PASS NSUZE POLICE STATION PASS KWAMAZIBUKO PROCEEDING WITH R614 TO FAIRBREEZE TURN RIGHT TO R102 MAIN ROAD TO TONGAAT TAXI RANK AND RETURN ALONG THE SAME ROUTE. | | | |
| 12.12 | BHAMSHELA TO KWA-MAPHUMULOFROM BHAMSHELA TAXI RANK ROAD R614 PASS NSUZE POLICE STATION LEFT TURN TO QINISANI SCHOOL CROSS THE BRIDGE TO UMVOTI T JUCTION AND TURN TOWARDS KWA-MAPHUMULO TAXI. | | | |
| 12.13 | FROM R614 ROAD PASS GLENSIDE FAWN LEAS STRAIGHT TO DALTON TAXI RANK AND RETURN ALONG THE SAME ROUTE. RANK RETURN ALONG THE SAME ROUTE. | | | |
| 12.14 | CONDITIONS 1.PASSENGERS MAY BE PICKED UP AND/ OR SET DOWN ONLY AT DESIGNATED TAXI RANKS OR TAXI STOPS, WHICH SHALL EXCLUDE BUS STOPS. 2. ENTRY OR RANKING ON PRIVATE PROPERTY IS NOT PERMITTED WITHOUT THE WRITTEN | | | |
| | PERMISSION OF THE LANDLORD, A COPY OF WHICH MUST BE SUPPLIED TO THE BOARD. 3. WITHOUT HAVING ENTERED INTO AN AGREEMENT WITH OTHER OPERATORS ON A COMMON ROUTE AS CONTEMPLATED BY SECTION 88(2)(B) OF ACT22 OF 2000 THE PICKING UP OR SETTING DOWN OF PASSENGERS ON SUCH ROUTE IS NOT PERMITTED. A COPY OF SUCH AGREEMENT MUST BE SUPPLIED TO THE BOARD. | | | |
| | 4. AT RANKS WHETHER ON-STREET OR OFF-STREET ONLY THE TAXIS THAT CAN BE ACCOMMODATED IN THE DEMARCATED AREA MAY OCCUPY THE RANK. EXCESS VEHICLES MUST HOLD ELSEWHERE. | | | |
| 12.15 | FROM TONGAAT TAXI RANK ON MARKET LANE TURN LEFT INTO R102 MAIN ROAD TURN LEFT NOODSBURG ROAD R614 TURN RIGHT KWAMAZIBUKO PASS QINISANI HIGH SCHOOL STRAIGHT AND CROSS THE BRIDGE PROCEED TO UMVOTI TAXI RANK RETURN ALONG THE SAME ROUTE. | | | |
| 12.16 | FROM TONGAAT TAXI RANK TO BELVEDERE | | | |
| | ON MARKET LANE TURN RIGHT INTO MAIN ROAD R102 TURN RIGHT INTO DAHLJA ROAD TO STATION AND PROCEED TO RANK. | | | |
| 12.17 | FROM TONGAAT TAXI RANK ON MARKET LANE TURN INTO R102 MAIN ROAD INTO MAIN ROAD (R102) INTOM41 SOUTH ONTO N2 WEST INTO N3 ONTO M13 JS MRWICK HIGHWAY TAKE OLD MAIN ROAD OFF-RAMP RIGHT INTO OLD MAIN ROAD INTO ANDERSON STREET TO PINETOWN TAXI RANK AND RETURN ALONG THE SAME ROUTE. | | | |
| 12.18 | FROM TONGAAT TAXI RANK ON MARKET LANE TURN RIGHT TO R102 MAIN ROAD, TURN LEFT INTO VINCENT DICKSON STREET, TURN LEFT INTO WICK STREET, LEFT INTO IRELAND STREET AND PROCEED TO THE TAXI RANK ON IRELAND STREET AND FROM VERULAM TO TONGAAT TAXI RANK ALONG THE SAME ROUTE. | | | |
| 12.19 | MANDINI TO STANGER | | | |
| | FROM MANDINI TAXI RANK MAKE USE OF OUTWARD ROUTES AS DETAILED IN ROUTE 1 ABOVE THEN AT AN INTERSECTION OF R102 AND BLYTHEDALE BEACH IN STANGER TURN RIGHT INTO LINK STREET AND RIGHT AGAIN JOINING BALCOMB STREET THEN LEFT INTO STANGER TAXI RANK. RETURN USING THE SAME ROUTE | | | |



LGKZNG27-2018-OCT

REGION: ALL

1) Application Number: APP0104275

3) Applicant: MW SITHOLE ID NO. 5903275732089

Association: PINETOWN TAXI OWNERS ASSOC.(HILL

STREET)

5) Existing Licence Holder: NOT APPLICABLE

ID NO. NOT APPLICABLE

2) Gazette Number: LGKZNG27-2018-OCT

4) Applicant Address: 12 DAYA BAGWAN ROAD NAGINA KWA-ZULU NATAL 3601

6) Existing Licence Holder Address:

NOT APPLICABLE

7) Type of application: NEW OPERATING LICENCE

9) Vehicle Type: MINIBUS

8) Operating Licence Number: 1262780

10) 1 X 12 (SEATED) + 0 (STANDING)

11) Region: DURBAN WEST

12.1 PINETOWN TO DURBAN.

FROM LINK ROAD TAXI RANK IN PINETOWN, LEFT INTO FORD ROAD, INTO CHAPEL STREET, RIGHT INTO CROMPTON STREET, LEFT INTO UNDERWOOD ROAD ALONG BARTLETT ROAD, STAPPLETON ROAD, ENTABENI ROAD AND CARVELL ROAD TO MAIN ROAD (M5) AND PROCEED ALONG M5 WHICH BECOMES SARNIA ROAD INTO UMBILO (R102), RIGHT INTO BEREA ROAD, INTO LANCERS ROAD, LEFT INTO WARWICK AVENUE, RIGHT INTO ALICE STREET, RIGHT INTO SOLDIERS WAY, LEFT INTO COMMERCIAL ROAD. LEFT INTO ALIWAL STREET, LEFT INTO ORDNANCE ROAD, INTO LEOPOLD STREET, LEFT INTO MARKET ROAD AND PROCEED TO RANK 95 ON MARKET ROAD.

RETURN.

1.1. FROM RANK 95 IN MARKET ROAD, LEFT INTO MOORE ROAD, RIGHT INTO (M4) SOUTHERN FREEWAY, TAKE OFF RAMP RIGHT INTO M7 (EDWIN SWALES DRIVE), RIGHT INTO SARNIA ROAD (M5) TO ROSSBURGH TAXI RANK 95 AND RETURN ALONG SARNIA ROAD (M5) WHICH BECOMES MAIN ROAD, UNDERWOOD ROAD, LEFT INTO OLD MAIN ROAD, LEFT INTO MOODIE STREET, RIGHT INTO HILL STREET, LEFT INTO LINK ROAD AND PROCEED TO THE LINK ROAD TAXI RANK IN PINETOWN.

ALTERNATIVE.

1.2. FROM RANK 95 IN MARKET ROAD FOLLOW THE SAME ROUTE AS IN 1.1 UP TO THE INTERSECTION BETWEEN SARNIA AND STELLA ROAD THEN PROCEED LEFT INTO AND ALONG STELLA ROAD UNTIL ITS JUNCTION WITH SARNIA ROAD AND PROCEED TO LINK ROAD TAXI RANK AS IN 1.1.

12.2 PINETOWN TO DURBAN MARKET.

5.1. FROM HILL STREET TAXI RANK, INTO HILL STREET, INTO ANDERSON ROAD, LEFT INTO OLD MAIN ROAD (M31) AN PROCEED TO JOIN INTO M13 AND PROCEED TO JOIN N3 TO DURBAN. UPON ENTERING DURBAN PROCEED LEFT TO BRICK FIELD ROAD TO DROP OFF ONLY AND RETURN INTO N3 AND TURN LEFT OFF THE N3 AT TOLLGATE TO DROP OFF ONLY. RETURN ONTO N3 AND PROCEED TO OLD DUTCH ROAD, TURN RIGHT INTO MARKET ROAD AND PROCEED TO RANK 122 TO DROP OFF AND PICK UP PASSENGERS.

RETURN TO N3 AND PROCEED ALONG BEREA ROAD SOUTH TO JAN SMUTS HIGHWAY AND PROCEED ALONG M13 INTO OLD MAIN ROAD (M31)AND TURN LEFT INTO ANDERSON STREET OR MOODIE STREET TO THE RANK IN HILL STREET.

ALTERNATIVE 1.

5.2. FROM PINETOWN TAXI RANK, INTO HILL STREET, INTO ANDERSON ROAD, RIGHT INTO OLD MAIN ROAD (M31) AND PROCEED ALONG (M31 TO M13 BECOMING JAN SMUTS HIGHWAY, LEFT INTO BEREA ROAD NORTH AND PROCEED TO OLD DUTCH ROAD, RIGHT INTO MARKET ROAD TO RANK 122 AND RETURN ALONG THE SAME ROUTE IN REVERSE.



LGKZNG27-2018-OCT

REGION: ALL

12.3 PINETOWN TO MPUMALANGA T/SHIP.

1.1. FROM PINETOWN HILL STREET TAXI RANK TURN RIGHT HILL STREET THEN JOINING ANDERSON ROAD - TURN LEFT AT THE ROBOT INTO OLD MAIN RD, RIGHT INTO M13 PROCEED TO KLOOF TAXI STOP-DROPPING -TO GILLITS TAXI STOP DROPPING AND PICKING UP PASSENGERS - TO EMBERTON TAXI STOP DROPPING AND PICKING UP PASSENGERS JOIN N3-TO CLIFFDALE TAXI STOP DROPPING AND PICKING UP PASSENGERS -ON THE N3 AT THE HAMMARSDALE INTERCHANGE TURN LEFT INTO P385 PASS WALLERS GARAGE TAXI STOP DROPPING AND PICKING UP PASSENGERS-HAMMARSDALE (WEBBER) TAXI STOP DROPPING AND PICKING UP PASSENGERS-CROSS THE BRIDGE TOWARDS MPUMALANGA T/SHIP TURN LEFT TO UNIT 6(H) TAXI STOP DROPPING AND PICKING UP PASSENGERS-TO UNIT 3 (C) TAXI STOP DROPPING AND PICKING UP PASSENGERS UNIT 4(D) TAXI STOP DROPPING AND PICKING UP PASSENGERS-UNIT 1 (A), BACK TO MPUMALANGA TAXI RANK DROPPING AND PICKING UP PASSENGERS AND RETURN TO PINETOWN TAXI RANK ALONG THE SAME ROUTE.

NB : ROUTE TO BE OPERATED STRICTLY IN ACCORDANCE WITH AGREEMENT WITH MPUMALANGA TAXI ASSOCIATION – LIMITED TO 37 VEHICLES PER DAY.

1.2 PINETOWN TAXI RANK TO HAMMARSDALE INDUSTRIAL AREA.

FROM PINETOWN HILL STREET TAXI RANK, RIGHT HILL STREET THEN JOINING ANDERSON ROAD TURN LEFT INTO OLD MAIN RD PROCEED AND TURN RIGHT INTO M13 PASS KLOOF, DROOPING AND PICKING UP PASSENGERS, TO MAYTIME, DROPPING AND PICKING UP PASSENGERS, TO GILLITS DROPPING AND PICKING UP PASSENGERS, TO EMBERTON DROPPING AND PICKING UP PASSENGERS, TO POLO PONY DROPPING AND PICKING UP PASSENGERS, AND RETURN TO N3 AND PROCEED TO HAMMARSDALE INTERCHANGE, LEFT INTO P385 DROPPING AND PICKING UP PASSENGERS, TURN LEFT TOWARDS HAMMARSDALE INDUSTRIAL AREA, DROPPING AND PICKING UP PASSENGERS, TURN RIGHT TO HAMMARSDALE SHOPPING CENTRE DROPPING AND PICKING UP PASSENGERS, TURN RIGHT TO HAMMARSDALE SHOPPING CENTRE DROPPING AND PICKING UP PASSENGERS, TURN RIGHT TO UMLABA VILLAGE, DROPPING AND PICKING UP PASSENGERS, TURN RIGHT TO UMLABA VILLAGE, DROPPING AND PICKING UP PASSENGERS, RETURN BACK TO PINETOWN ALONG THE SAME ROUTE DROPPING AND PICKING UP PASSENGERS AND RETURN ALONG THE SAME ROUTE IN REVERSE.

NB : ROUTE TO BE OPERATED STRICTLY IN ACCORDANCE WITH AGREEMENT WITH MPUMALANGA TAXI ASSOCIATION – LIMITED TO 37 VEHICLES PER DAY.

12.4 4. PINETOWN TO SPRINGFIELD PARK.

FROM HILL STREET TAXI RANK INTO HILL STREET, INTO ANDERSON ROAD, RIGHT INTO OLD MAIN ROAD (M31) LEFT INTO ST. JOHNS AVENUE (M19), PROCEED ALONG M19 TO THE INTERSECTION WITH N2. TURNS LEFT SERVICE ROAD, RIGHT INANDA ROAD (M21) AND PROCEED TO SPRINGFIELD INDUSTRIAL PARK ALONG PALMFIELD ROAD (PICK UP AND DROP OFF) AND RETURN ALONG THE SAME ROUTE TO PINETOWN IN REVERSE.

NB: NO RANKING IS PERMITTED IN SPRINGFIELD AND PASSENGERS MAY ONLY BE PICKED UP AND OR SET AT DESIGNATED TAXI STOPS.

12.5 PINETOWN TO WESTWOOD MALL VIA WESTVILLE NORTH.

FROM PINETOWN HILL STREET NO 580 RIGHT INTO ANDERSON ROAD RIGHT INTO OLD MAIN ROAD, PROCEED TO COWIES HILL JOIN M13, PICK UP AND DROP OFF ALONG THE ROUTE E.G. WESTVILLE CENTRE AND RETURN LEFT INTO UNIVERSITY ROAD / ESSEX TERRANCE INTO WESTWOOD MALL RANK AND RETURN.

12.6 PINETOWN TO UNIVERSITY OF KWAZULU NATAL VIA WESTVILLE NORTH.

FROM HILL STREET TAXI RANK, RIGHT INTO ANDERSON, RIGHT INTO OLD MAIN ROAD, PROCEED TO COWIES HILL AND JOIN M13, DROP AND PICK UP PASSENGERS AT WESTVILLE CENTRE AND PROCEED STRAIGHT TO UNIVERSITY WESTVILLE CAMPUS AND RETURN USING THE SAME ROUTE. CONDITIONS NO DROPPING OR PICKING UP OF PASSENGERS OUTSIDE WESTWOOD MALL (UNIVERSITY ROAD/ESSEX TERRACE) ON RETURN TRIP.

12.7 FROM PINETOWN HILL STREET TAXI RANK TURN RIGHT INTO HILL STREET, JOINING ANDERSON ROAD, RIGHT INTO OLD MAIN ROAD PICKING UP PASSENGERS, TURN LEFT AT ST. JOHNS AVENUE (M19), TURN LEFT INTO N2, INTO THE M41 OFF-RAMP INTO PHOENIX HIGHWAY AND PROCEED TO HILL STREET TAXI RANK IN REVERSE.



LGKZNG27-2018-OCT

REGION: ALL

12.8 PINETOWN TO ISIPINGO

FROM PINETOWN HILL STREET TAXI RANK SAME AS UMLAZI NMR UP TO N2, LEFT EXIT 154 LEFT INTO GRIMSBY ROAD, PASS CLAIRWOOD HOSPITAL TAXI STOP, DROPPING PASSENGERS-TAKE RIGHT INTO M30/SOUTH COAST ROAD, LEFT INTO PRINCE MCWAYIZENI DRIVE, LEFT INTO OLD SOUTH COAST ROAD, LEFT INTO R102 DROPPING PASSENGERS, BECOMING JEFFELS ROAD, LEFT ALONG JEFFELS ROAD, RIGHT INTO OLD MAIN ROAD AND PANK AT THE INTERSECTION OF OLD MAIN ROAD AND PARDY ROAD. RETURN TRIP: RETURN TO M35/OLD MAIN ROAD, TURN RIGHT INTO R102 AND LEFT INTO N2 AND TAKE LEFT TO N3 TAKE LEFT INTO M13, TAKE LEFT EDEN ROAD, RIGHT M5/ STAPLETON ROAD, LEFT M31/OLD MAIN ROAD, TURN RIGHT INTO ESCOMBE ROAD, DROPPING PASSENGERS AT FRAME TAXI STOP, TURN LEFT TAKE SHEPSTONE ROAD, TURN RIGHT INTO CROMPTON STREET DROPPING PASSENGERS –TURN RIGHT INTO OLD MAIN ROAD, LEFT ANDERSON ROAD, LEFT STANFIELD LANE, RIGHT HILL STREET TAXI RANK.

12.9 PINETOWN TO WESTMEAD INDUSTRIAL AREA.

ROUTE 4: FROM PINETOWN HILL STREET TAXI RANK RIGHT TO ANDERSON ROAD LEFT TO OLD MAIN ROAD RIGHT TO GILLITS ROAD PROCEEDING AND SETTING DOWN PASSENGERS ON THE INDUSTRIES PROCEED TO MOTALA FARM WHICH IS SITUATED ALONG FACTORIES PICK UP AND SET DOWN PASSENGERS DOWN TO ALEXANDER ROAD TO EDGEWOOD COLLEGE RETURN TO OLD MAIN ROAD RIGHT TO ANDERSON ROAD LEFT TO STANFIELD LANE TO PINETOWN HILL STREET TAXI RANK.

12.10 3

PINETOWN TO WESTVILLE PRISON

FROM PINETOWN HILL STREET TAXI RANK RIGHT TO ANDERSON ROAD, LEFT TO OLD MAIN ROAD, RIGHT TO STAPLETON ROAD, LEFT TO M13, INTO N3, OFF RAMP TO AND TURN RIGHT TO SPINE ROAD, RIGHT TO ACCESS ROAD, TO WESTVILLE PRISON AND RETURN ON THE SAME ROUTE TO PINETOWN HILL STREET TAXI RANK.



LGKZNG27-2018-OCT

REGION: ALL

Application Number: APP0104276

3) Applicant: MW SITHOLE ID NO. 5903275732089

Association: PINETOWN TAXI OWNERS ASSOC.(HILL

STREET)

Existing Licence Holder: NOT APPLICABLE

ID NO. NOT APPLICABLE

Gazette Number: LGKZNG27-2018-OCT 2)

4) **Applicant Address:** 12 DAYA BAGWAN ROAD **NAGINA KWA-ZULU NATAL**

3601

Existing Licence Holder Address:

NOT APPLICABLE

7) Type of application: NEW OPERATING LICENCE

Vehicle Type: MINIBUS 11) Region: DURBAN WEST

8) Operating Licence Number: 1278123

1 X 15 (SEATED) + 0 (STANDING)

12.1 PINETOWN TO DURBAN.

FROM LINK ROAD TAXI RANK IN PINETOWN, LEFT INTO FORD ROAD, INTO CHAPEL STREET, RIGHT INTO CROMPTON STREET, LEFT INTO UNDÉRWOOD ROAD ALONG BARTLETT ROAD, STAPPLETON ROAD, ENTABENI ROAD AND CARVELL ROAD TO MAIN ROAD (M5) AND PROCEED ALONG M5 WHICH BECOMES SARNIA ROAD INTO UMBILO (R102), RIGHT INTO BEREA ROAD, INTO LANCERS ROAD, LEFT INTO WARWICK AVENUE, RIGHT INTO ALICE STREET, RIGHT INTO SOLDIERS WAY, LEFT INTO COMMERCIAL ROAD. LEFT INTO ALIWAL STREET, LEFT INTO ORDNANCE ROAD, INTO LEOPOLD STREET, LEFT INTO MARKET ROAD AND PROCEED TO RANK 95 ON MARKET ROAD.

RFTURN

1.1. FROM RANK 95 IN MARKET ROAD, LEFT INTO MOORE ROAD, RIGHT INTO (M4) SOUTHERN FREEWAY, TAKE OFF RAMP RIGHT INTO M7 (EDWIN SWALES DRIVE), RIGHT INTO SARNIA ROAD (M5) TO ROSSBURGH TAXI RANK 95 AND RETURN ALONG SARNIA ROAD (M5) WHICH BECOMES MAIN ROAD, UNDERWOOD ROAD, LEFT INTO OLD MAIN ROAD, LEFT INTO MOODIE STREET, RIGHT INTO HILL STREET, LEFT INTO LINK ROAD AND PROCEED TO THE LINK ROAD TAXI RANK IN PINETOWN.

ALTERNATIVE.

1.2. FROM RANK 95 IN MARKET ROAD FOLLOW THE SAME ROUTE AS IN 1.1 UP TO THE INTERSECTION BETWEEN SARNIA AND STELLA ROAD THEN PROCEED LEFT INTO AND ALONG STELLA ROAD UNTIL ITS JUNCTION WITH SARNIA ROAD AND PROCEED TO LINK ROAD TAXI RANK AS IN 1.1.

12.2 PINETOWN TO DURBAN MARKET.

5.1. FROM HILL STREET TAXI RANK, INTO HILL STREET, INTO ANDERSON ROAD, LEFT INTO OLD MAIN ROAD (M31) AN PROCEED TO JOIN INTO M13 AND PROCEED TO JOIN N3 TO DURBAN. UPON ENTERING DURBAN PROCEED LEFT TO BRICK FIELD ROAD TO DROP OFF ONLY AND RETURN INTO N3 AND TURN LEFT OFF THE N3 AT TOLLGATE TO DROP OFF ONLY. RETURN ONTO N3 AND PROCEED TO OLD DUTCH ROAD, TURN RIGHT INTO MARKET ROAD AND PROCEED TO RANK 122 TO DROP OFF AND PICK UP PASSENGERS

RETURN TO N3 AND PROCEED ALONG BEREA ROAD SOUTH TO JAN SMUTS HIGHWAY AND PROCEED ALONG M13 INTO OLD MAIN ROAD (M31)AND TURN LEFT INTO ANDERSON STREET OR MOODIE STREET TO THE RANK IN HILL STREET.

ALTERNATIVE 1

5.2. FROM PINETOWN TAXI RANK, INTO HILL STREET, INTO ANDERSON ROAD, RIGHT INTO OLD MAIN ROAD (M31) AND PROCEED ALONG (M31 TO M13 BECOMING JAN SMUTS HIGHWAY, LEFT INTO BEREA ROAD NORTH AND PROCEED TO OLD DUTCH ROAD, RIGHT INTO MARKET ROAD TO RANK 122 AND RETURN ALONG THE SAME ROUTE IN REVERSE.



LGKZNG27-2018-OCT

REGION: ALL

12.3 PINETOWN TO MPUMALANGA T/SHIP.

1.1. FROM PINETOWN HILL STREET TAXI RANK TURN RIGHT HILL STREET THEN JOINING ANDERSON ROAD - TURN LEFT AT THE ROBOT INTO OLD MAIN RD, RIGHT INTO M13 PROCEED TO KLOOF TAXI STOP-DROPPING -TO GILLITS TAXI STOP DROPPING AND PICKING UP PASSENGERS - TO EMBERTON TAXI STOP DROPPING AND PICKING UP PASSENGERS JOIN N3-TO CLIFFDALE TAXI STOP DROPPING AND PICKING UP PASSENGERS -ON THE N3 AT THE HAMMARSDALE INTERCHANGE TURN LEFT INTO P385 PASS WALLERS GARAGE TAXI STOP DROPPING AND PICKING UP PASSENGERS-HAMMARSDALE (WEBBER) TAXI STOP DROPPING AND PICKING UP PASSENGERS-CROSS THE BRIDGE TOWARDS MPUMALANGA T/SHIP TURN LEFT TO UNIT 6(H) TAXI STOP DROPPING AND PICKING UP PASSENGERS-TO UNIT 3 (C) TAXI STOP DROPPING AND PICKING UP PASSENGERS-TO UNIT 3 (C) PASSENGERS-UNIT 1 (A), BACK TO MPUMALANGA TAXI RANK DROPPING AND PICKING UP PASSENGERS AND RETURN TO PINETOWN TAXI RANK ALONG THE SAME ROUTE.

NB : ROUTE TO BE OPERATED STRICTLY IN ACCORDANCE WITH AGREEMENT WITH MPUMALANGA TAXI ASSOCIATION – LIMITED TO 37 VEHICLES PER DAY.

1.2 PINETOWN TAXI RANK TO HAMMARSDALE INDUSTRIAL AREA.

FROM PINETOWN HILL STREET TAXI RANK, RIGHT HILL STREET THEN JOINING ANDERSON ROAD TURN LEFT INTO OLD MAIN RD PROCEED AND TURN RIGHT INTO M13 PASS KLOOF, DROOPING AND PICKING UP PASSENGERS, TO MAYTIME, DROPPING AND PICKING UP PASSENGERS, TO GILLITS DROPPING AND PICKING UP PASSENGERS, TO EMBERTON DROPPING AND PICKING UP PASSENGERS, TO POLO PONY DROPPING AND PICKING UP PASSENGERS, AND RETURN TO N3 AND PROCEED TO HAMMARSDALE INTERCHANGE, LEFT INTO P385 DROPPING AND PICKING UP PASSENGERS, TURN LEFT TOWARDS HAMMARSDALE INDUSTRIAL AREA, DROPPING AND PICKING UP PASSENGERS, TURN RIGHT TO HAMMARSDALE SHOPPING CENTRE DROPPING AND PICKING UP PASSENGERS, TURN RIGHT TO HAMMARSDALE SHOPPING CENTRE DROPPING AND PICKING UP PASSENGERS, TURN RIGHT TO UMLABA VILLAGE, DROPPING AND PICKING UP PASSENGERS, TURN RIGHT TO UMLABA VILLAGE, DROPPING AND PICKING UP PASSENGERS, RETURN BACK TO PINETOWN ALONG THE SAME ROUTE DROPPING AND PICKING UP PASSENGERS AND RETURN ALONG THE SAME ROUTE IN REVERSE.

NB : ROUTE TO BE OPERATED STRICTLY IN ACCORDANCE WITH AGREEMENT WITH MPUMALANGA TAXI ASSOCIATION – LIMITED TO 37 VEHICLES PER DAY.

12.4 4. PINETOWN TO SPRINGFIELD PARK.

FROM HILL STREET TAXI RANK INTO HILL STREET, INTO ANDERSON ROAD, RIGHT INTO OLD MAIN ROAD (M31) LEFT INTO ST. JOHNS AVENUE (M19), PROCEED ALONG M19 TO THE INTERSECTION WITH N2. TURNS LEFT SERVICE ROAD, RIGHT INANDA ROAD (M21) AND PROCEED TO SPRINGFIELD INDUSTRIAL PARK ALONG PALMFIELD ROAD (PICK UP AND DROP OFF) AND RETURN ALONG THE SAME ROUTE TO PINETOWN IN REVERSE.

NB: NO RANKING IS PERMITTED IN SPRINGFIELD AND PASSENGERS MAY ONLY BE PICKED UP AND OR SET AT DESIGNATED TAXI STOPS.

12.5 PINETOWN TO WESTWOOD MALL VIA WESTVILLE NORTH.

FROM PINETOWN HILL STREET NO 580 RIGHT INTO ANDERSON ROAD RIGHT INTO OLD MAIN ROAD, PROCEED TO COWIES HILL JOIN M13, PICK UP AND DROP OFF ALONG THE ROUTE E.G. WESTVILLE CENTRE AND RETURN LEFT INTO UNIVERSITY ROAD / ESSEX TERRANCE INTO WESTWOOD MALL RANK AND RETURN.

12.6 PINETOWN TO UNIVERSITY OF KWAZULU NATAL VIA WESTVILLE NORTH.

FROM HILL STREET TAXI RANK, RIGHT INTO ANDERSON, RIGHT INTO OLD MAIN ROAD, PROCEED TO COWIES HILL AND JOIN M13, DROP AND PICK UP PASSENGERS AT WESTVILLE CENTRE AND PROCEED STRAIGHT TO UNIVERSITY WESTVILLE CAMPUS AND RETURN USING THE SAME ROUTE. CONDITIONS NO DROPPING OR PICKING UP OF PASSENGERS OUTSIDE WESTWOOD MALL (UNIVERSITY ROAD/ESSEX TERRACE) ON RETURN TRIP.

12.7 FROM PINETOWN HILL STREET TAXI RANK TURN RIGHT INTO HILL STREET, JOINING ANDERSON ROAD, RIGHT INTO OLD MAIN ROAD PICKING UP PASSENGERS, TURN LEFT AT ST. JOHNS AVENUE (M19), TURN LEFT INTO N2, INTO THE M41 OFF-RAMP INTO PHOENIX HIGHWAY AND PROCEED TO HILL STREET TAXI RANK IN REVERSE.



LGKZNG27-2018-OCT

REGION: ALL

12.8 PINETOWN TO ISIPINGO

FROM PINETOWN HILL STREET TAXI RANK SAME AS UMLAZI NMR UP TO N2, LEFT EXIT 154 LEFT INTO GRIMSBY ROAD, PASS CLAIRWOOD HOSPITAL TAXI STOP, DROPPING PASSENGERS-TAKE RIGHT INTO M30/SOUTH COAST ROAD, LEFT INTO PRINCE MCWAYIZENI DRIVE, LEFT INTO OLD SOUTH COAST ROAD, LEFT INTO R102 DROPPING PASSENGERS, BECOMING JEFFELS ROAD, LEFT ALONG JEFFELS ROAD, RIGHT INTO OLD MAIN ROAD AND RANK AT THE INTERSECTION OF OLD MAIN ROAD AND PARDY ROAD. RETURN TRIP: RETURN TO M35/OLD MAIN ROAD, TURN RIGHT INTO R102 AND LEFT INTO N2 AND TAKE LEFT TO N3 TAKE LEFT INTO M13, TAKE LEFT EDEN ROAD, RIGHT M5/ STAPLETON ROAD, LEFT M31/OLD MAIN ROAD, TURN RIGHT INTO ESCOMBE ROAD, DROPPING PASSENGERS AT FRAME TAXI STOP, TURN LEFT TAKE SHEPSTONE ROAD, TURN RIGHT INTO CROMPTON STREET DROPPING PASSENGERS –TURN RIGHT INTO OLD MAIN ROAD, LEFT ANDERSON ROAD, LEFT STANFIELD LANE, RIGHT HILL STREET TAXI RANK.

12.9 PINETOWN TO WESTMEAD INDUSTRIAL AREA.

ROUTE 4: FROM PINETOWN HILL STREET TAXI RANK RIGHT TO ANDERSON ROAD LEFT TO OLD MAIN ROAD RIGHT TO GILLITS ROAD PROCEEDING AND SETTING DOWN PASSENGERS ON THE INDUSTRIES PROCEED TO MOTALA FARM WHICH IS SITUATED ALONG FACTORIES PICK UP AND SET DOWN PASSENGERS DOWN TO ALEXANDER ROAD TO EDGEWOOD COLLEGE RETURN TO OLD MAIN ROAD RIGHT TO ANDERSON ROAD LEFT TO STANFIELD LANE TO PINETOWN HILL STREET TAXI RANK.

12.10

PINETOWN TO WESTVILLE PRISON

FROM PINETOWN HILL STREET TAXI RANK RIGHT TO ANDERSON ROAD, LEFT TO OLD MAIN ROAD, RIGHT TO STAPLETON ROAD, LEFT TO M13, INTO N3, OFF RAMP TO AND TURN RIGHT TO SPINE ROAD, RIGHT TO ACCESS ROAD, TO WESTVILLE PRISON AND RETURN ON THE SAME ROUTE TO PINETOWN HILL STREET TAXI RANK.

7)



GAZETTE

LGKZNG27-2018-OCT

REGION: ALL

Gazette Number: LGKZNG27-2018-OCT

Application Number: APP0104278

Applicant: BP MAVUNDLA 3) ID NO. 9003285933086

Association: UMLAZI A B C AND W TAXI OWNERS

ASSOCIATION

5) Existing Licence Holder: T L MAVUNDLA

Type of application: NORMAL TRANSFER

ID NO. 6612065247088

36 INWABI ROAD **ISIPINGO**

Applicant Address:

4110

4031

2)

4)

KWA-ZULU NATAL

Existing Licence Holder Address: F590 UMI AZI T/SHIP UMI AZI, DURBAN KWA ZULU NATAL

Operating Licence Number: 8)

LGKZN1203000819

10) 1 X 14 (SEATED) + 0 (STANDING)

Vehicle Type: MINIBUS

11) Region: NINGIZMU 2

FROM EMAWELENI TAXI RANK ALONG ANY OF THE ROUTES TO MANGOSUTHU HIGHWAY, ALONG 12.1 MANGOSUTHU HIGHAY, INTO R102, LEFT INTO HIMALAYAS ROAD OFF RAMP, RIGHT INTO HIMALAYAS ROAD, LEFT INTO CHIEF ALBERT LUTHULI FREEWAY (M4), RIGHT INTO WEST STREET, RIGHT INTO POINT ROAD, RIGHT INTO BAY TERRACE, RIGHT INTO SHEPSTONE ROAD, LEFT INTO PINE STREET, INTO RUSSELL STREET, AND PROCEED TO THE RANK IN RUSSELL STREET FROM EMAWELWENI TAXI RANK ALONG ANY OF THE ROUTES INTO AND ALONG MANGOSUTHU HIGHWAY, LEFT INTO PRINCE MSHIYENI HOSPITAL AND RETURN, TURNING RIGHT INTO MANGOSUTHU HIGHWAY, LEFT INTO SIBUSISO MDAKANE ROAD, INTO PRINCE MCWAYIZENI ROAD, PROCEED TO EZIMBUZINI TAXI RANK AND RETURN TO EMAWELWENI TAXI RANK ALONG THE SAME ROUTE IN

REVERSE."4. RETURN JOURNEY: DURBAN TO UMLAZI (A,B,C & W) "FROM THE TAXI RANK ON RUSSELL STREET, ALONG RUSSELL STREET, LEFT INTO LEOPOLD STREET, INTO MARKET ROAD, INTO CHIEF ALBERT LUTHULI FREEWAY (M4), INTO MANGOSUTHU HIGHWAY (M30) OFF RAMP, INTO MANGOSUTHU HIGHWAY, RIGHT INTO SOLOMON MAHLANGU ROAD, AND PROCEED ALONG ANY OF ROUTES IN REVERSE TO THE STARTING POINT.

FROM EZIMBUZINI TAXI RANK, RIGHT INTO PRINCE MCWAYIZENI ROAD, INTO SIBUSISO MADAKANE ROAD, LEFT INTO MANGOSUTHU HIGHWAY, RIGHT INTO SOLOMON MAHLANGU ROAD, LEFT INTO VENIYENI ROAD AND PROCEED ALONG ROUTES (1) OR (2) TO THE STARTING POINT.

- 12.2 FROM EMAWELENI TAXI RANK (ON ROAD 2003), ALONG ROAD 2003, RIGHT INTO BLESSING MABASO ROAD, RIGHT INTO ROAD 336, RIGHT INTO ROAD NO.304, RIGHT INTO VENIYENI, RIGHT INTO SOLOMON MAHLANGU, LEFT INTO MANGOSUTHU HIGHWAY.
- FROM EMAWELWENI TAXI RANK (ON ROAD 2003) ALONG ROAD 2003, LEFT INTO VENIYENI ROAD, 123 RIGHT INTO ROAD NO.403 AND RETURN, RIGHT INTO SOLOMON MAHLANGU, LEFT INTO MANGOSUTHU HIGHWAY.
- 12.4 DURBAN TO UMLAZI (A.B.C & W)

FROM THE TAXI RANK ON RUSSELL STREET, ALONG RUSSELL STREET, LEFT INTO LEOPOLD STREET, INTO MARKET ROAD, INTO CHIEF ALBERT LUTHULI FREEWAY (M4), INTO MANGOSUTHU HIGHWAY (M30) OFF RAMP, INTO MANGOSUTHU HIGHWAY, RIGHT INTO ŜOLÓMON MAHLANGU ROAD, AND PROCEED ALONG ANY OF ROUTES (1) OR (2) IN REVERSE TO THE STARTING POINT. EZINMBUZINI TO UMLAZI (A, B, C & W)
FROM EZIMBUZINI TAXI RANK, RIGHT INTO PRINCE MCWAYIZENI ROAD, INTO SIBUSISO MADAKANE

ROAD, LEFT INTO MANGOSUTHU HIGHWAY, RIGHT INTO SOLOMON MAHLANGU ROAD, LEFT INTO VENIYENI ROAD AND PROCEED ALONG ROUTES (1) OR (2) TO THE STARTING POINT.



LGKZNG27-2018-OCT

REGION: ALL

1) Application Number: APP0104283

 Applicant: VD JULA ID NO. 6101295356083

Association: BAMBANANI TAXI ASSOCIATION(KZN)

5) Existing Licence Holder: NOT APPLICABLE ID NO. NOT APPLICABLE

7) Type of application: NEW OPERATING LICENCE

9) Vehicle Type: MINIBUS11) Region: UGU-OGWINI

2) Gazette Number: LGKZNG27-2018-OCT

4) Applicant Address: P O BOX 66300 MUNSTER 4278

6) Existing Licence Holder Address: NOT APPLICABLE

8) Operating Licence Number: NOTAVAILABLE

10) 1 X 15 (SEATED) + 0 (STANDING)

12.1 4 PORT EDWARD / XOLO / GCILIMA ROUTE

PORT EDWARD TAXI RANK TOWARDS XOLO ROUTE TRIBAL AREA, PORT EDWARD / IZINGOLWENI TAR ROAD, TURN RIGHT PENDUKA TOWARDS GCILIMA AND TOWARDS MARGATE TAXI RANK PROCEED WITH GRAVEL ROAD -PENDUKA MANZAMHLOPHE GRAVEL ROAD PROCEED PASS JABULANI STORE D1095 GRAVEL XOLO SERVICE GRAVEL ROAD PROCEED ALONG TOWARDS GDILIMA, KWAMKHIZA STORE - DROP OFF AND PICK UP TURN LEFT TO D1092 NKONENI, TURN AROUND AT NKONENI / TUTUKA TAXI RANK, TURN RIGHT - OKHUSHWINI GRAVEL ROAD - THOKOTHE ROAD - SERVICE ROAD, DELIHLAZO TAXI RANK, TURN AROUND SAME ROUTE BACK.

12.2 GCILIMA TO MARGATE GCILIMA TAXI RANK.

FROM GCILIMA R-D MARGATE, SERVICE TURN LEFT NKAMPINI-MBAMBI HIGH SCHOOL PICK UP DROP OFF MQADI STOPPING ZONE, TURN RIGHT D203- BHOKODISA, STOP AT MHLABULUNGILE SCHOOL, THANDOKUHLE STORE/SHAKA STORE DROP OFF AND PICK UP, PROCEED ALONG D203, TURN LEFT R61 TOWARDS MARGATE, TURN LEFT AT RAMSGATE TURN OFF, TURN RIGHT AT ALFORD AVENUE, TURN LEFT IN MARINE DRIVE, TURN INTO EMOYENI TAXI RANK, RETURN SAME BACK TO GCILIMA.

12.3 8.GCILIMA ROUTE TO MARGATE.

FROM GCILIMA TAXI RANK, GCILIMA ROAD, MARGATE SERVICE TURN LEFT NKAMPINI MBAMBI HIGH SCHOOL PICK UP AND DROP OFF, MQADI STOPPING ZONE TURN RIGHT D203 BHOKODISA, STOP AT MHLABULUNGILE SCHOOL, THANDOKUHLE / SHAKA STORE DROP OFF AND PICK UP, PROCEED ALONG D203, TURN LEFT AT R61 TOWARDS MARGATE, TURN LEFT AT RAMSGATE TURN OFF, TURN LEFT IN MARINE DRIVE, TURN RIGHT INTO EMOYENI TAXI RANK, AND RETURN OPPOSITE ROUTE BACK.

12.4 GCILIMA TO MARGATE

GCILIMA TAXI RANK, GCILIMA ROAD, MARGATE, SERVICE - TURN LEFT NKAMPINI - MBAMBI HIGH SCHOOL PICK UP AND DROP OFF, MQADI STOPPING ZONE, TURN RIGHT D203 - BHODISA, STOP AT MHLABULUNGILE SCHOOL, THANDOKUHLE / SHAKA STORE DROP OFF AND PICK UP PROCEED ALONG D203, TURN LEFT R61 TOWARDS MARGATE, TURN LEFT AT RAMSGATE TURN OFF, TURN RIGHT AT ALFORD AVENUE, TURN LEFT IN MARINE DRIVE, TURN RIGHT INTO EMOYENI TAXI RANK, RETURN OPPOSITE ROUTE BACK.

12.5 MVUTSHINI TO MARGATE.

FROM MVUTSHINI STAR POINTS TAXI RANK, PROCEED WITH GRAVEL ROAD TO MANKUNTSHANE PICK UP AT MBHELE BUS STOP, TURN RIGHT TO D1091 AT BANGUNI STORE PICK UP BANGUNI STORE, PROCEED THEN TURN LEFT INTO GRAVEL ROAD OATLANDS TOWARDS GAMALAKHE, TURN RIGHT INTO FASCADALE ROAD TO RAMSGATE PICK UP AND DROP OFF RAMSGATE TURN LEFT WITH R620 TO MARGATE-PROCEED WITH MARINE DRIVE TURN RIGHT TO MARGATE TAXI RANK, SAME ROUTE BACK TO MVUTSHINI.

12.6 FROM MARGATE TAXI RANK TURN LEFT IN R61 MARINE DRIVE PROCEED ON THE R61 TOWARDS RAMSGATE, USE OLD RAMSGATE ROAD - ROAD AT SOUTHBROOM, TURN RIGHT INTO BUSHY VALE NO.1 PROCEED ON GRAVEL ROAD COME OUT AT BUSHY VALE NO.3 D337 - MARINA BEACH, PICK UP AT GCILIMA PHATHWA HIGH SCHOOL, TURN ON THE R102MARINA BEACH, PICK AND DROP OFF ZONE AT SOUTHBROOM, TURN LEFT ON THE R102 TO RAMSGATE, TAKE RAMSGATE TURN OFF ON TOLL ROAD, TURN RIGHT AT ALFORD AVENUE, TURN LEFT IN R61 MARINE DRIVE TURN RIGHT INTO EMOYENI TAXI RANK.



LGKZNG27-2018-OCT

REGION: ALL

12.7 MVUSHINI ROUTE

TURN LEFT INTO MARINE DRIVE, PROCEED STRAIGHT INTO MARINE DRIVE ,TURN RIGHT INTO FASCADALE ROAD TURN RIGHT INTO GRAVEL ROAD - OATSLANDS - TOWARDS GAMALAKHE, TURN RIGHT INTO D1097,TURN LEFT INTO D1091 AT BUNGANI STORE PROCEED STRAIGHT INTO GRAVEL ROAD, PICK UP AND DROP OFF AT THE STAR POINTS RANK, MVUTSHINI STOP - OFF AND PICK UP, WILTON ROAD - PROCEED LEFT STOP AT MBHELE STOP - PICK UP AND DROP OFF POINTS, TURN RIGHT MANKUTSHANE ROAD GRAVEL ,TURN AROUND AT MANKUTSHANE RANK SAME ROUTE BACK TO MARGATE.

12.8 PORT TO PORT SHEPSTONE

FROM TAXI RANK TURN RIGHT IN MARINE DRIVE - R61, PROCEED WITH MARINE DRIVE TOWARDS SHELLEY BEACH, MANABA PICK UP ON MARINE DRIVE - GOLDEN MOON, DROP OFF IN MARINE DRIVE - UVONGO BUS STOP UVONGO - MARINE DRIVE PICK UP AND DROP OFF AT ST. MICHAEL-ON- SEA PROCEED MARINE DRIVE R61 TOWARDS SHELLY BEACH, STOP AT ABRIE SPIES MARINE DRIVE AT PICK UP AND DROP OFF ZONE PROCEED WITH MARINE DRIVE, STOP AND PICK UP IN MARINE DRIVE (OLD DRIVE-IN), PROCEED WITH MARINE DRIVE-PICK UP AND DROP OFF AT OLD MCDONALDS FARM, STOP AND DROP OFF AT PORT SHEPSTONE TECHNIKON PROCEED WITH THE R61 - TURN RIGHT AT QUARRY ROAD INTERSECTION, TURN LEFT IN BAZELY ROAD, TURN LEFT IN CONNER STREET, TURN RIGHT IN MCARTHUR STREET, TURN RIGHT IN DENNIS SHEPSTONE, TURN LEFT IN RYDER STREET ACROSS NELSON MANDELA DRIVE INTO PORT SHEPSTONE TAXI RANK SAME ROUTE BACK.

12.9 FROM PORT EDWARD TO PORT SHEPSTONEFROM PORT EDWARD TAXI RANK TURN RIGHT TO THE ROBOT, AT THE ROBOT TURN LEFT TO R61 AND PROCEED WITH R61 TOWARDS MUNSTER PICK UP AND DROP OFF AT MUNSTER, PROCEED TO TRAFALGAR PICK UP AND DROP OFF AND PROCEED TOWARDS SAN LAMEER PICK UP AND DROP OFF MARINA BEACH PROCEED TOWARDS SOUTHBROOM BUS STOP PICK UP AND DROP. PROCEED STRAIGHT WITH R61, TURN LEFT TO ALFORD ROAD AND TURN RIGHT WITH ALFORD TO R620, PROCEED WITH R620 MARINE DRIVE TO MANABA PICK UP AND DROP OFF AT MANABA BUS STOP, PROCEED WITH MARINE DRIVE UVONGO PICK UP AND DROP OFF UVONGO BUS STOP, PROCEED TO ST MICHAELS PICK UP AND DROP OFF, PROCEED WITH MARINE DRIVE TOWARDS MC DONALDS FARM STOP AND DROP OFF PORT SHEPSTONE TECHNIKON PROCEED WITH R61TURN RIGHT AT QUARRY ROAD INTERSECTION TURN LEFT IN BAZLEY ROAD TURN LEFT INTO CORNNER ROAD TURN RIGHT IN MC ARTHUR STREET TURN RIGHT IN DENNIS SHEPSTONE TURN LEFT IN RYDER STREET ACROSS NELSON MANDELA INTO PORT SHEPSTONE TAXI RANK SAME ROUTE BACK TO PORT EDWARD. (CHANGE OF STARTING POINT) AS PER THE DECISION OF THE BOARD.

12.10 MARGATE TO PORT EDWARD

FROM MARGATE TAXI RANK TURN LEFT TO MARINE DRIVE,PICK UP AT VILLA DEL SOL,TURN RIGHT ALFORD AVENUE 61 - TURN LEFT R61 TOLL ROAD,PROCEED WITH TOLL THROUGH SOUTHBHROOM,PICK UP AND DROP OFF SOUTHBROOM,PROCEED ALONG R620 TOWARDS PORT EDWARD,PICK UP AND DROPOFF AT SAN LAMEER,PROCEED ON THE R620 TOWARDS TRAFALGAR,PICK AND DROP OFF AT TRAFALGAR PROCEED ON THE R620 TOWARDS MUNSTER,PICK UP AND DROP OFF AT MUNSTER,PROCEED ON THE R620 PICK UP AND DROP OFF AT IZINGOLWENI TURN OFF,PROCEED R620 TOWARDS PORT EDWARDS SAME ROUTE BACK TO MARGATE.

12.11 2. PORT EDWARD /IZINGOLWENI/BRAEMER/MARGATE ROUTE.

FROM BRAEMAR ROAD, IZINGOLWENI, PORT EDWARD, TURN LEFT INTO BRAEMAR ROAD, PROCEED ALONG BRAEMAR ROAD TOWARDS IZINGOLWENI, TURN RIGHT - GRAVEL ROAD BRAEMAR/ NZIMANDE ROAD, ENKONENI STORE-DROP OFF AND PICK UP, PROCEED ALONG GRAVEL ROAD- ENKOMENI TOWARDS NZIMANDE, PROCEED ALONG PASS ENTABENI SCHOOL, PROCEED SOMBISI STORE, TURN LEFT D861 TO WOZA PROCEED TO BAMBULA TAXI RANK TONGAAT ROAD TOWARDS PORT EDWARD PROCEED PAST TONGASI SCHOOL, TONGASI TAXI RANK,BALUNA ROAD TURN RIGHT TOWARDS PORT EDWARD TAXI RANK SAME ROUTE BACK.

12.12 FROM PORT EDWARD TAXI RANK TURN RIGHT INTO MAIN ROAD ROBOTS PROCEED R61 TOLL TOWARDS MARGATE, PROCEED R61 PAST PALM BEACH, TURN LEFT TOWARDS IZINGOLWENI, NZIMAKWE ROAD - TAR ROAD PROCEED TO THE OLD MUNSTER ROAD – MUNSTER SHOPPING CENTRE, TURN RIGHT INTO IZINGOLWENI GRAVEL ROAD PASS JERICO STORE, PICK UP AND DROP OFF AT GATE STORE, TONGASI ROAD D1097,TURN RIGHT D0861 - WOZA ROAD PROCEED STRAIGHT ALONG WOZA ROAD, TURN LEFT TO PORT EDWARD TAXI RANK.



LGKZNG27-2018-OCT

REGION: ALL

12.13 8. LAMONT ROUTE - MARGATE.

FROM MANKUTSHANE RANK, TURN RIGHT GRAVEL ROAD D1091, STOP MONDE HIGH SCHOOL PROCEED ALONG D1091 GRAVEL ROAD, DLAMINI STOP PICK AND DROP OFF,MTHOMBOTHI SCHOOL STOPPING ZONE PROCEED ALONG TO LUDIMOLA CLINIC – PICK AND DROP OFF ZONE, LAMONG BIG STOP - STOP OFF AND PICK UP - DIP TANK, TURN OFF TO SERVICE ROAD NQMWEMABALA, TURN RIGHT TOWARDS SUNDUZA ROAD PROCEED STRAIGHT WITH DINGSTONE GRAVEL ROAD, TURN AROUND AT SUNDUZA TAXI RANK USE THE SAME ROUTE BACK TO MARGATE TAXI RANK AND RETURN

12.14 PORT EDWARD TO WOZA / NZIMAKWE ROUTE.

FROM PORT EDWARD TAXI RANK TURN RIGHT INTO MAIN ROAD ROBOT, PROCEED R61 TOLL TOWARDS MARGATE, PROCEED R61 PALM BEACH, TURN LEFT TOWARDS IZINGOLWENI. NZIMAKWE ROAD ---TARR ROAD, PROCEED TO MUNSTER ROAD ?MUNSTER SHOPPING CENTRE, TURN RIGHT INTO IZINGOLWENI GRAVEL ROAD PASS JERICHO STORE PICK UP AND DROP OFF AT GATE STORE, THONGASI ROAD D1097, TURN RIGHT D0861- WOZA ROAD, PROCEED STRAIGHT ALONG WOZA ROAD, TURN LEFT TO PORT EDWARD TAXI RANK.

- 12.15 FROM PORT EDWARD / XOLO/ GCILIMA ROUTEPORT EDWARD TAXI RANK TOWARDS XOLO ROUTE TRIBAL AREA, PORT EDWARD/ IZINGOLWENI TARR ROAD, TURN RIGHT PENDUKA TOWARDS GCILIMA AND MARGATE TAXI RANK, PROCEED WITH GRAVEL ROAD --- PENDUKA MANZAMHLOPHE GRAVEL ROAD, PROCEED PASS JABULANI STORE D1095 GRAVEL XOLO SERVICE GRAVEL ROAD, PROCEED ALONG TOWARDS GCILIMA, KWA MKHIZE STORE ? DROP OFF AND PICK UP, TURN LEFT TO D1092 NKOTHANENI, TURN AROUND AT NKOTHANENI/THUTHUKA TAXI RANK, TURN RIGHT OKHUSHWINI GRAVEL ROAD, THOKOTHE ROAD SERVICE DELIHLAZO TAXI RANK, TURN AROUND SAME BACK.
- 12.16 PORT EDWARD TO MARGATE.

FROM PORT EDWARD TAXI RANK TURN RIGHT TO THE ROBOT, AT THE ROBOT TURN LEFT TO R61 AND PROCEED WITH R61 TOWARDS MUNSTER PICK UP AND DROP OFF AT MUNSTER, PROCEED TO TRAFALGAR PICK UP AND DROP OFF AND PROCEED TOWARDS SAN LAMEER PICK UP AND DROP OFF MARINA BEACH PROCEED TOWARDS SOUTHBROOM BUS STOP PICK UP AND DROP OFF, PROCEED STRAIGHT WITH R61, TURN LEFT TO ALFORD ROAD AND TURN RIGHT WITH ALFORD TO R620, PROCEED WITH R620 TO EMOYENI TAXI RANK, SAME ROUTE BACK TO THE RANK.

12.17 STARTING POINT – BREAMER ROAD, IZINGOLWENI, PORT EDWARD TURN LEFT INTO BREAMER ROAD. PROCEED ALONG BREAMER ROAD TOWARDS IZINGOLWENI, TURN RIGHT- GRAVEL ROAD BREAMER /NZIMAKWE ROAD, ENKONENI STORE- DROP OFF AND PICK UP, PROCEED ALONG GRAVEL ROAD – ENKONENI TOWARDS NZIMAKWE, PROCEED ALONG, PASS ENTABENI SCHOOL, PROCEED SOMPISI STORE, TURN LEFT D861 TO WOZA, PROCEED TO BHAMBULA TAXI RANK, THONGASI ROAD TOWARDS PORT EDWARD, PROCEED PASS THONGASI SCHOOL, THONGASI TAXI RANK, BALULA ROAD, TURN RIGHT TOWARDS PORT EDWARD TAXI RANK, SAME ROUTINE BACK.

7)



GAZETTE

LGKZNG27-2018-OCT

REGION: ALL

1) **Application Number: APP0104290** 2) Gazette Number: LGKZNG27-2018-OCT 4) Applicant Address:

3) **Applicant:** T NHLAPHO ID NO. 7201225370086

Association: MADADENI TAXI OWNERS ASSOCIATION

5) Existing Licence Holder: ES PAGATI

Type of application: NORMAL TRANSFER

ID NO. 5212260323080

Vehicle Type: MINIBUS

Existing Licence Holder Address:

P O BOX 10211 MADADENI **KWA-ZULU NATAL**

P.O BOX 60169

INGQAYIZIVELE

Operating Licence Number: 8)

LGKZN0103000667

10) 1 X 15 (SEATED) + 0 (STANDING)

11) Region: AMAJUBA

- FROM NEWCASTLE TAXI RANK AND FROM MADADENI SECTION 6 TO VRYHEID FROM NEWCASTLE TAXI 12.1 RANK IN NEWCASTLE PROCEED STRAIGHT ACROSS TERMINUS STREET, INTO VOORTREKKER STREET, TURN LEFT AT KIRKLAND STREET, TURN RIGHT AT ALLAN STREET (MAIN STREET) PROCEED STRAIGHT VIA ARBOR PARK SUBURBS, TURN LEFT ENTER N11 ROAD PROCEED STRAIGHT, TURN RIGHT INTO P483 PROCEED STRAIGHT TURN LEFT AT CAVERN ROBOT TO (PICK UP POINT) SECTION 6 RETURN THE SAME ROAD TO CAVERN ROBOT, TURN LEFT AT ROBOT, ENTER P483 ROAD, VIA OSIZWENI TO UTRECHT, TURN RIGHT AT UTRECHT ROAD INTERSECTION ENTER R34 ROAD PROCEED.
- 12.2 NEWCASTLE TO ESTCOURT. FROM NEWCASTLE APPROVED TAXI RANK, TURN RIGHT AT VOORTREKKER, TURN LEFT TO KIRKLAND STREET, TURN RIGHT ENTER ALLEN STREET, TURN RIGHT TO N11, TURN LEFT TO HELPMEKKAR, TURN TO PETERS ROAD, TURN RIGHT TO COLENSE ROAD, TURN LEFT TO R103, ENTER ALEXANDRA ROAD, TURN RIGHT TO HARDING STREET ENTER APPROVED ESTCOURT TAXI RANK. RETURN WITH THE SAME ROUTE TO NEWCASTLE.
- 12.3 NEWCASTLE TO LADYSMITH. FROM NEWCASTLE APPROVED TAXI RANK PROCEED ACROSS TERMINUS STREET ENTER VOORTREKKER STREET TURN LEFT AT KIRKLAND STREET, TURN RIGHT ENTER ALLEN STREET, TURN RIGHT TO N11 JOIN CRAWCHAW STREET, TURN LEFT ENTER LADYSMITH APPROVED TAXI RANK RETURN WITH THE SAME ROUTE TO NEWCASTLE.
- 12.4 NEWCASTLE TO PITERMARITZBURG. FROM NEWCASTLE APPROVED TAXI RANK PROCEED ACROSS TERMINUS STREET, ENTER VOORTREKKER STREET, TURN LEFT TO KIRKLAND STREET, TURN RIGHT ENTER ALLEN STREET. TURN LEFT TO N11, TURN LEFT TO HELPMEKKAR ROAD, TURN RIGHT TO PETERS ROAD THROUGH INDUSTRIAL, TURN RIGHT TO COLENSO ROAD, TURN RIGHT TON3, TURN LEFT TO CHURCH STREET, TURN LEFT TO EAST STREET ENTER PIETERMARITZBURG APPROVED TAXI RANK. RETURN WITH THE SAME ROUTE TO NEWCASTLE.
- 12.5 NEWCASTLE TO DURBAN. FROM NEWCASTLE APPROVED TAXI RANK, PROCEED ACROSS TERMINUS STREET, TURN RIGHT AT VOORTREKKER STREET, TURN LEFT INTO KIRKLAND STREET, TURN RIGHT ENTER ALLEN STREET PROCEED STRAIGHT, TURN RIGHT TO N11, TURN LEFT TO HELPMEKKAR, TURN RIGHT TO PETERS ROAD, TURN RIGHT TO COLENSO ROAD, TURN LEFT TO R103, TURN LEFT TO N3, TURN LEFT TO ALICE STREET, TURN LEFT TO ALBERT ROAD, TURN RIGHT TO MNGENI ROAD ENTER APPROVED DURBAN TAXI RANK CORNER OF UMNGENI ROAD AND OSBORN ROAD. RETURN WITH THE SAME ROUTE TO **NEWCASTLE**
- 12.6 FROM MADADENI SHOPRITE SHOPPING CENTRE TO ALL SECTIONS WITHIN MADADENI TOWNSHIP. PICK AND DROP TO AND FROM AND TURN TO MADADENI SHOPRITE SHOPPING CENTRE.
- 12.7 NEWCASTLE TAXI RANK TO NEWCASTLE TOWNLANDS. FROM TAXI RANK INTO TERMINUS STREET TURN LEFT AT VOORTREKKER STREET TURN LEFT INTO KIRKLAND STREET, TURN LEFT INTO ALLEN STREET, PROCEED STRAIGHT TURN RIGHT AT DRAKENSBURG DRIVE PROCEED STRAIGHT, VIA MONTE VISTA, TURN LEFT INTO AQUAMARINE DRIVE, TURN RIGHT INTO AMETHYST ROAD PROCEED STRAIGHT TURN RIGHT AT DRAKENSBURG DRIVE, TURN LEFT INTO VICTORIA ROAD PROCEED STRAIGHT VIA AMAJUBA LODGE, CHECKERS SHOPPING CENTRE, TURN RIGHT AT ROBOT INTO ALLEN STREET PICK AND DROP TO AND FROM. RETURN WITH SAME ROUTE TO NEWCASTLE TAXI RANK.



LGKZNG27-2018-OCT

REGION: ALL

12.8 | MADADENI TO SECTION 6 IN NEWCASTLE TO NONGOMA.

FROM MADADENI SECTION 6 PROCEED STRAIGHT TO CAVAN FARM ROBOT, TURN LEFT ROAD INTERSECTION ENTER P483 ROAD, VIA OSIZWENI TO UTRECHT, TURN RIGHT AT UTRECHT ROAD INTERSECTION ENTER R34 ROAD PROCEED STRAIGHT VIA NHLAZADELO SCHOOL, TURN LEFT AT BLOOD RIVER ENTER R33 AND R34 TO VRYHEID PROCEED STRAIGHT AT CROSS ROADS BEFORE REACHING VRYHEID ON REACHING R34 ROAD PROCEED STRAIGHT VIA BHEKUZULU TOWNSHIP ENTER R69 ROAD LOUWSBURG, PROCEED STRAIGHT VIA DRIEFONTEIN, VIA CORONATION, TURN RIGHT ENTER R618 ROAD VIA NGOME FOREST, VIA BENEDICT HOSPITAL TO NONGOMA TOWN PROCEED STRAIGHT ENTER NONGOMA TAXI RANK, RETURN SAME ROUTE TO MADADENI SECTION 6 AND NEWCASTLE.

12.9 NEWCASTLE TO EMPANGENI.

FROM MADADENI SECTION 6 AND NEWCASTLE TAXI RANK. FROM NEWCASTLE TAXI RANK PROCEED ACROSS TERMINUS STREET INTO VOORTREKKER STREET, TURN LEFT AT KIRKLAND STREET, TURN RIGHT AT ALLEN STREET PROCEED STRAIGHT VIA ARBOR PARK SUBURB, TURN LEFT INTO N11 ROAD PROCEED STRAIGHT TURN RIGHT TO P483 ROAD VIA BLAAUBOSCH OSIZWENI TO UTRECHT, TURN RIGHT AT UTRECHT ROAD INTERSECTION ENTER R34 ROAD PROCEED STRAIGHT TURN LEFT AT BLOODRIVER ENTER R33 ROAD AND R34 PROCEED STRAIGHT VIA STILWATER BP GARAGE ON ROAD TO VRYHEID, TURN RIGHT AT CROSS ROADS BEFORE ENTERING VRYHEID PROCEED ON R34 ROAD VIA VRYHEID PROCEED STRAIGHT VIA MELMOTH, TURN LEFT AT ENKWALINI NDUNDULU AREA PROCEED STRAIGHT ON R34 ENTER EMPANGENI MAIN ROAD TURN RIGHT AT BOXER SHOPPING CENTER ENTER ?A? TAXI RANK EMPANGENI, RETURN SAME ROUTE TO MADADENI SECTION 6 NEWCASTLE.

12.10 NEWCASTLE TO NORMANDIEN.

FROM NEWCASTLE TAXI RANK EXIT WITH TERMINUS STREET TURN LEFT WITH SUTHERLAND STREET TURN RIGHT WITH SCOTT STREET TO LENNOXTON WITH ROAD P39 TO NORMANDIEN PICK AND DROP RETURNING USING SAME ROUTE.

12.11 NEWCASTLE TO UTRECHT.

FROM NEWCASTLE TAXI RANK WITH VOORTREKKER STREET TURN LEFT TO 34 KIRKLAND STREET AND TURN LEFT TO 31 ALLEN STREET AND TURN LEFT TO JOIN N11 ROAD TURN RIGHT TO UTRECHT ROAD AND TURN LEFT TO UTRECHT INTO APPROVED TAXI RANK AND RETURN BACK USING THE SAME ROUTE.

12.12 NEWCASTLE TO DUNDEE.

FROM NEWCASTLE APPROVED TAXI RANK PROCEED ACROSS TERMINUS STREET, ENTER VOORTREKKER STREET TURN LEFT TO KIRKLAND STREET, TURN RIGHT ENTER ALLEN STREET, PROCEED TURN LEFT TO N11 PROCEED STRAIGHT TURN LEFT TO R621 VIA NDH ENTER PROCEED STRAIGHT VIA HUTTERNSPRUT TURN LEFT TO DUNDEE ENTER LANDMAN STREET TURN LEFT ENTER DUNDEE APPROVED TAXI RANK RETURN WITH SAME ROUTE TO NEWCASTLE.

12.13 JOBSTOWN / EMASONDEZA ROUTE.

FROM KWADANISA STOP JOBSTOWN, TURN RIGHT ON ROAD D1335, VIA ZUKA TRUST FARM, TURN LEFT JOBSTOWN SCHOOL AND ISIKHALISEZWE S. PRIMARY SCHOOL, PROCEED ACROSS THEKU RIVER, VIA MASKRAAL PROCEED STRAIGHT, ENTER SECTION MADADENI, TURN RIGHT AT ISCOR HOSTEL, VIA ISCOR HOSTEL (INGQAYI HOSTEL) PROCEED STRAIGHT TURN LEFT AT EMATSHENI AMHLOPHE, TURN RIGHT AT CORNER HOUSE KWAMDLALOSE PROCEED STRAIGHT TURN LEFT SHOPRITE CHECKERS ENTER CHECKERS APPROVED TAXI RANK OFF-LOAD AND RETURN WITH SAME ROUTE TO MASONDEZA. ALTERNAIVE ROUTE FROM KWAMDLALOSE CORNER HOUSE PROCEED STRAIGHT VIA CHECKERS SHOPPING CENTER, VIA SECTION 3 CLINIC, TURN RIGHT AT ROAD INTERSECTION PROCEED STRAIGHT VIA KWASIBALI TURN LEFT AT METHODIST CHURCH PROCEED STRAIGHT VIA SECTION 1 TAXI RANK VIA EKHUZANI, VIA EMBONGOLWENI, VIA BP GARAGE, VIA IKHWEZI SECTION, VIA MADADENI POLICE STATION AT THE ROBOT TURN LEFT PROCEED STRAIGHT ENTER MAGISTRATE AND WELFARE OFFICE PARKING AND LOAD / OFFLOAD. RETURN THE SAME ROUTE TO MADADENI CHECKERS.



LGKZNG27-2018-OCT

REGION: ALL

12.14 SIBHASHA (KILBARCHAN).

FROM NEWCASTLE TAXI RANK, TURN LEFT INTO TERMINUS STREET, TURN RIGHT AT VOORTREKKER STREET, TURN LEFT AT KIRKLAND STREET, AND TURN RIGHT AT ALLEN STREET.

ALTERNATIVE

FROM NEWCASTLE TAXI RANK, TURN RIGHT AT TERMINUS STREET, TURN LEFT AT SUTHERLAND STREET, TURN LEFT AT HOSPITAL VIA PROVINCIAL HOSPITAL NEWCASTLE PRISON TURN RIGHT INTO ALLEN STREET, PROCEED TURN RIGHT INTON11 LADYSMITH ROAD, TURN RIGHT TO INDIAN VILLAGE RETURN SAME ROUTE ACROSS N11, LEFT INTO KILBARCHEN VILLAGE, TURN LEFT AT 4TH AVENUE RETURN SAME ROUTE TURN LEFT INTO INGAGANE ROAD, TURN LEFT TO KILBARCHEN GOLF CLUB RETURN SAME ROUTE TURN LEFT, AT BUTHELEZI STREET VIA OLD POWERSTATION. PROCEED STRAIGHT INTO INGAGANE TOWNSHIP TURN LEFT INTO INGAGANE CLUB INTO 3RD AVENUE AT INGAGANE TOWNSHIP OFFICE RETURN WITH SAME ROUTE TO MADADENI.

AI TERNATIVE

ROUTE FROM NEWCASTLE TAXI RANK PROCEED ACROSS TERMINUS STREET, TURN LEFT AT VOORTREKKER STREET, TURN RIGHT AT KIRKLAND STREET, PROCEED STRAIGHT TURN LEFT AT SUTHERLAND STREET VIA PICK N PAY SHOPPING CENTER VIA TECHNIKON SA. TURN LEFT AT HOSPITAL STREET PROCEED STRAIGHT TURN RIGHT ALLEN STREET VIA ARBOR PARK SUBURB, TURN LEFT ENTER N11 TURN RIGHT INTO P483 ROAD TO MADADENI, OSIZWENI AND UTRECHT, TURN RIGHT KARBOCHEM VIA KARBOCHEM PROCEED STRAIGHT VIA ROY POINT CEMETERY, PROCEED STRAIGHT ENTER VEZIBUHLE SETTLEMENT (KNOWN AS EMPONGPONGWENI) RETURN WITH THE SAME ROUTE TO NEWCASTLE APPROVED TAXI RANK. ALTERNATIVE TO ROUTE 11TURN RIGHT TO BALLANGEIGCH AND RETURN AND TURN LEFT TO VEZIBUHLE.

12.15 IMPONDO/BAHLOKAZI.

FROM NEWCASTLE APPROVED TAXI RANK, TURN RIGHT AT TERMINUS STREET, TURN LEFT AT GURTHERLAND STREET, TURN RIGHT AT SCOTTS STREET, VIA PICK N PAY SHOPPING CENTRE, PROCEED STRAIGHT VIA CAPRICORNA HOTEL, ENTER BOUNDARY STREET AT LENOXTON TOWNSHIP, PROCEED VIA CALTEX GARAGE (PETROL), VIA RICHVIEW CIVIC HALL, VIA BABS SCRAP YARD, VIA NCANDU COMBINED SCHOOL, TURN LEFT AT CHEMSFORD ROAD, VIA FARMERS ASSOCIATION AUCTION SALE, TURN RIGHT TO ROAD D502 TO EKUSENI YOUTH DEVELOPMENT CENTRE, ENTER CHEMPSFORD ROAD, PROCEED STRAIGHT. AT CHEMPSFORD DAM, TURN RIGHT INTO ROAD R621 TO BAHLOKAZI HIGH SCHOOL. RETURN WITH THE SAME ROAD R621 FROM HAIGH SCHOOL VIA CHEMSFORD WATER WORKS. RETURN WITH THE SAME ROUTE FROM GIJIMA SCHOOL R621, TURN RIGHT AT CHELMSFORD DAM. RETURN WITH THE SAME ROUTE TO NEWCASTLE APPROVED TAXI RANK.

- 12.16 FROM APPROVED TAXI RANK IN NEWCASTLE PROCEED STRAIGHT ACROSS TERMINUS STREET INTO VOORTREKKER STREET, TURN LEFT AT KIRKLAND STREET, TURN RIGHT AT ALLEN STREET PROCEED STRAIGHT, VIA ARBOR PARK SUBURB. TURN LEFT ENTER N11 ROAD, TURN RIGHT INTO P483 ROAD VIA OSIZWENI TO UTRECHT, TURN RIGHT AT UTRECHT ROAD INTERSECTION ENTER ROAD R34 ROAD. PROCEED STRAIGHT AT BLOOD RIVER PROCEED STRAIGHT ACROSS R33 ROAD ENTER P54 ROAD TO NQUTHU, TURN LEFT AT KWAGRACE SHOPPING CENTRE PROCEED STRAIGHT ON THAT ROAD ENTER MONDLO. TURN LEFT TO MONDLO TAXI RANK. RETURN SAME ROUTE TO NEWCASTLE.
- 12.17 FROM APPROVES TAXI RANK IN NEWCASTLE PROCEED STRAIGHT ACROSS TERMINUS STREET INTO VOORTREKKER STREET, TURN LEFT AT KIRKLAND STREET, TURN RIGHT AT ALLEN STREET PROCEED STRAIGHT, VIA ARBOR PARK SUBURB, TURN LEFT ENTER N11 ROAD THEN TURN RIGHT INTO P483 ROAD VIA OSIZWENI ROAD TO UTRECHT, TURN RIGHT AT UTRECHT ROAD INTERSECTION ENTER R34 ROAD. PROCEED STRAIGHT AT BLOOD RIVER CROSSROAD PROCEED ACROSS R33 ROAD ENTER P54 ROAD TO NQUTHU APPROVED TAXI RANK DESTINATION, RETURN SAME ROUTE TO NEWCASTLE.
- 12.18 FROM NEWCASTLE TAXI RANK, PROCEED STRAIGHT ACROSS TERMINUS STREET INTO VOORTREKKER STREET PROCEED STRAIGHT, TURN LEFT AT KIRKLAND STREET, TURN RIGHT AT ALLEN STREET PROCEED STRAIGHT VIA ARBOR PARK SUBURB, TURN LEFT ENTER N11 ROAD PROCEED STRAIGHT, TURN RIGHT INTO P483 VIA OSIZWENI TO UTRECHT, TURN RIGHT AT UTRECHT ROAD INTERSECTION ENTER R34 ROAD PROCEED STRAIGHT, TURN LEFT AT STILWATER BP GARAGE PROCEED STRAIGHT ENTER R33 ROAD TO PAULPIETERSBURG TURN RIGHT AT KRUGER STREET PROCEED STRAIGHT ENTER PAULPIETERSBURG TAXI RANK. RETURN SAME ROUTE TO NEWCASTLE.



LGKZNG27-2018-OCT

REGION: ALL

12.19 FROM NEWCASTLE TAXI RANK, PROCEED STRAIGHT ACROSS TERMINUS STREET INTO VOORTREKKER STREET PROCEED STRAIGHT, TURN LEFT AT KIRKLAND STREET, TURN RIGHT AT ALLEN STREET PROCEED STRAIGHT VIA ARBOR PARK SUBURB, TURN LEFT ENTER N11 ROAD PROCEED STRAIGHT, TURN RIGHT INTO P483 VIA OSIZWENI TO UTRECHT, TURN RIGHT AT UTRECHT ROAD INTERSECTION ENTER R34 ROAD PROCEED STRAIGHT, TURN LEFT AT BLOOD RIVER ENTER R33 ROAD AND R34 PROCEED STRAIGHT TO VRYHEID, TURN LEFT AT STILWATER BP GARAGE PROCEED STRAIGHT ENTER R33 ROAD TO PAULPIETERSBURG TURN RIGHT AT KRUGER STREET PROCEED STRAIGHT ENTER PAULPIETERSBURG TAXI RANK. RETURN SAME ROUTE TO NEWCASTLE.

FROM NEWCASTLE TAXI RANK PROCEED STRAIGHT ACROSS TERMINUS STREET TURN LEFT AT KIRKLAND STREET TURN RIGHT AT ALLEN STREET (MAIN STREET) PROCEED STRAIGHT TO ARBOR PARK SUBURB TURN LEFT ENTER N11 ROAD, PROCEED STRAIGHT TURN RIGHT INTO R483 TO OSIZWENI, UTRECHT TURN RIGHT AT UTRECHT ROAD INTERSECTION ENTER R34 ROAD PROCEED STRAIGHT TURN LEFT AT BLOODRIVER ROAD INTERSECTION ENTER R33 AND R34 PROCEED STRAIGHT TO STILWATER BP GARAGE TURN RIGHT AT CROSS ROAD BEFORE REACHING VRYHEID PROCEED ON R34 TO BHEKZULU TOWNSHIP ENTER R69 ROAD TO LOUWSBURG TURN LEFT AT ROAD INTERSECTION ENTER R66 ROAD TO MAGUDU, TURN LEFT ENTER N2 ROAD PROCEED STRAIGHT ENTER PONGOLA TAXI RANK RETURN SAME ROUTE TO NEWCASTLE.



LGKZNG27-2018-OCT

REGION: ALL

1) Application Number: APP0104305

 Applicant: S NZIMANDE ID NO. 9702055540084

Association: NYANDEZULU TAXI ASSOCIATION

5) Existing Licence Holder: NT NZIMANDE

ID NO. 6604075316086

2) Gazette Number: LGKZNG27-2018-OCT

4) Applicant Address: P O BOX 2135 PORT SHEPSTONE 4240

6) Existing Licence Holder Address:

PO BOX 2135 PORTSHEPSTONE

4240

7) Type of application: NORMAL TRANSFER

9) Vehicle Type: MINIBUS11) Region: UGU-OGWINI

8) Operating Licence Number: LGKZN1003000718

10) 1 X 15 (SEATED) + 0 (STANDING)

12.1 GUGULETHU TO PORTSHEPSTONE.

1. GUGULETHU D916, OKHALWENI, MADLALA, RAILWAY TRACKING, TURN RIGHT TO P55 NORTON FARM. NYANDEZULU RANK, KWANTAKA, BOMELA CHURCH, FAITH CHURCH, KWATATA, NQOKO BOTTLE STORE, MDLUNGWANA, SANGWENI RANK, BETENIA, SPORT GROUND, FLUSNER FARM SETTLEMENT STORE, TURN LEFT IZOTSHA ROBOTS, ZEST, APOSTODEN, MEMEZI, NORWEGIAN CHURCH, KZT, JOIN N2 MARBURG AND TURN RIGHT MANDELA DRIVE GATES, PORT NATAL, TAJ HOTEL, TURN LEFT ROBOTS AND RIGHT INTO PORT SHEPSTONE RANK DIRECT AND RETURN.

(THESE ARE PICKING AND DROPPINGS).

ALTERNATIVE 1.

GUGULETHU D916 OKHALWENI, MADLALA, RAILWAY TRACKING, TURN LEFT ON P55 PADDOCK ROAD, TURN LEFT AT PLANGWENI, MATHANGE, MADLALA, MANSFIELD FARM, LAYNETTE ROAD, D178 MCHUNU STORE, MBUMBAZI, TURN OFF NORTON FARM, NYANDEZULU TAXI RANK, PROCEED WITH PICKUPS AND DROPS ON PARAGRAPH 01 TURN LEFT AT ROBOT T O RIDER STREET TO PORT SHEPSTONE TAXI RANK DIRECT AND RETURN.

AI TERNATIVE 2

GUGULETHU D916 OKHALWENI SPORT GROUNDS, COMMUNITY HALL ESIKHALENI, MZINDLE, KWA MAFU, NO1. THINGWANA BRIDGE, MADWALENI, MZINDLE, KWA MAFU, NO. 1 THINGWANA BRIDGE, MADWALENI, KWAMAFU NO.2, RAILWAY TRACKING TURN RIGHT P55 USING ROUTE STATE ON PARAGRAPH 02.

ALTERNATIVE 3.

GUGULETHU D916 OKHALWENI, MADLALA, NSANGWINI, MADLALA TURN RIGHT TO P55 NYANDEZULU, KWANTAKA, BOMELA, KWATATA, ASSEMBLIES OF GOD, SANGWENI, BUYANI, CROSS IZOTSHA ROBOTS P55, FOSI, TURN LEFT MYOLA, DRIVE INN, MC DONALD FARM, NASH GARAGE, BOBOYI RIVER, OSLO BEACH 01, OLSO BEACH 02, DAWN VIEW, SHIP WRECK, HOSPITAL, CORNER STREET, MCARTHUR STREET REYNOLD STREET, DENNIS SHEPSTONE STREET, QUARRY ROAD CROSS ROBOT AT NELSON MANDELA DRIVE INTO RIDER STREET INTO PORT SHEPSTONE TAXI RANK DIRECT AND RETURN.

12.2 NYANDEZULU TAXI RANK, MBUTHWENI, SHABENI, THINGWANA RIVER, DAFELENI STORE ROAD A442, MAPHUMULO, NKOMO, DLANGENI ESIKHALENI, NDUMENI FARM TURN OFF DIP TANK, WESELI, BHULUNGA, THAFENI KWAHLONGWA, BHEQU, BRIDGE, INSINGIZI SCHOOL D1055 BACK TO P55 PROCEED TO PORT SHEPSTONE USING PARAGRAPH 01 DIRECT AND RETURN NYANDEZULU P55 PROCEED TO PORT SHEPSTONE TURN RIGHT TO KWAMAMTOLO STORE ROAD A2408, SHIBE TO MASELE, MBELE MKHIZE, MATOTO TURN AROUND PROCEED AND JOIN P55 TO PORT SHEPSTONE TAXI RANK.



LGKZNG27-2018-OCT

REGION: ALL

| 12.3 | FROM OHLANGENI (BOUNDARIES), EZIMANGWENI, MAVUNDLA SCHOOL TURN SHELEMBE FLUSNERS FARM, STAND PIPE, MSIKABA A2410, SANGWENI TAXI RANK, BETHANI SPORT GROUND, BUYANI, CROSS ROBOTS P55, FOSI, SHELLY BEACH BUS STOP, TURN RIGHT AND JOIN R620. PICK & PAY, UNION MOTORS, ST MIKES DROP OFF R620, UVONGO BUS STOP, DOUGLAS MITCHEL BIRD PARK DROP OFF, FEDERATED TIMBERS, MANABA, LUCKYS LOMAN, MIDAS, INTO MARINE DRIVE, ROAD, INTO R620, TO MARGATE TAXI. |
|------|--|
| 12.4 | FROM SANGWENI TAXI RANK TURN LEFT TO ROAD D1014, MZOTHO PICK UP, ZULU GUMBI, MTOLO PICK UP, NKOSI NDWALANE, IZOTSHA RIVER BOUNDARY TURN AROUND TO P55 TOWARDS, MARGATE DIRECT AND RETURN. |
| 12.5 | ESIGQOKWENI CRÈCHE, MACHI, TURN RIGHT INTO P55 INYANDEZULU KWANTAKA, BOMELA CHURCH, FAITH MISSION, KWATATA, NQOKO BOTTLE STORE, MDLUNGWANA, SANGWENI, RANK, BETINIA, SPORT GROUND, KLUSNER FARM SETTLEMENT STORE, TURN LEFT IZOTSHA ROBOTS, ZEST, APOSTOLIDEN, MEMEZI, NORWEGIAN CHURCH, KZT JOIN N2 MARBURG AND TURN RIGHT INTO MANDELA DRIVE, BATES, PORT SHEPSTONE TAXI RANK DIRECT AND RETURN. |
| 12.6 | FROM ESIGQOKWENI CRÈCHE MACHU TURN RIGHT INTO P55 INYANDEZULU KWANTAKA, BOMELA CHURCH, FAITH MISSION, KWATATA, NQOKO BOTTLE STORE, MDLUNGWANA, SANGWENI RANK, BETINA SPORT GROUND, KLUSNER FARM SETTLEMENT STORE, GO THROUGH IZOTSHA ROBOTS, KWAFOSI, SOUTH COAST MALL, JOIN R620. SHELLY BEACH BUS STOP, UNION MOTORS, ST MITCHEL, UVONGO BUS STOP, DOUGLAS MITCHEL, BIRD PARK DROP OFF, FEDERATED TIMBERS, MANABA, LUCKY LOMATI, MIDAS, TURN LEFT AT ROBOT INTO MARINE DRIVE, MARGATE HOTEL, MARGATE SANDS, TURN RIGHT INTO UPLAND ROAD AND TURN RIGHT INTO ERASMUS ROAD, SAPS, AND TURN LEFT INTO R620 TO MARGATE TAXI RANK DIRECT AND RETURN USING THE SAME ROUTE. |



THE TAXI RANK ON MARKET ROAD.

GAZETTE

LGKZNG27-2018-OCT

REGION: ALL

1) **Application Number: APP0104314** 2) Gazette Number: LGKZNG27-2018-OCT 3) Applicant: MS MBHELE 4) Applicant Address: ID NO. 8305305924081 220 LONDON HOUSE Association: UMNGENI TAXI ASSOCIATION 356 WEST STREET **DURBAN** 4001 5) Existing Licence Holder: NOT APPLICABLE **Existing Licence Holder Address: ID NO. NOT APPLICABLE** NOT APPLICABLE 7) Type of application: NEW OPERATING LICENCE 8) **Operating Licence Number: NOTAVAILABLE** 9) Vehicle Type: MINIBUS 10) 1 X 14 (SEATED) + 0 (STANDING) 11) Region: DURBAN CENTRAL 12.1 RETURN JOURNEY: FROM KOZI PLACE, LEFT INTO INTERSITE AVENUE, LEFT INTO UMGENI ROAD, INTO SOLDIERS WAY, RIGHT INTO QUEEN STREET, RIGHT INTO RUSSEL STREET, LEFT INTO LEOPOLD STREET, RIGHT INTO WARWICK AVENUE, RIGHT INTO ALICE STREET, RIGHT INTO MARKET ROAD, AND PROCEED TO THE TAXI RANK ON MARKET ROAD. 12.2 FOWARD JOURNEY: MARKET ROAD, RIGHT INTO LEOPOLD STREET, RIGHT INTO WARWICK AVENUE, RIGHT INTO ALICE STREET, LEFT INTO ALBERT STREET, INTO UMGENI ROAD, INTO NORTH COAST ROAD, RIGHT INTO OLD NORTH COAST ROAD AND RETURN. 12.3 FORWARD JOURNEY: START-MARKET ROAD RIGHT INTO LEOPOLD STREET, RIGHT INTO WARWICK AVENUE, RIGHT INTO ALICE STREET, LEFT INTO ALBERT STREET, INTO UMNGENI ROAD, RIGHT INTO INTERSITE AVENUE, RIGHT INTO KOZI PLACE AND RETURN. 12.4 RETURN JOURNEY:

OLD NORTH COAST ROAD, LEFT INTO NORTH COAST ROAD, INTO UMGENI ROAD, INTO SOLDIERS WAY, RIGHT INTO QUEEN STREET, RIGHT INTO RUSSEL STREET, LEFT INTO LEOPOLD STREET, RIGHT INTO WARWICK AVENUE RIGHT INTO ALICE STREET, RIGHT INTO MARKET ROAD, AND PROCEED TO



LGKZNG27-2018-OCT

| | SANN | Province of KwaZulu-Natal | | REGION: ALL | |
|------|---|--|------------------|---|--|
| 1) | Application | Number: APP0104317 | 2) | Gazette Number: LGKZNG27-2018-OCT | |
| 3) | ID NO . 6401 | MW MBAMBO 135377087 I: REUNION TAXI ASSOCIATION | 4) | Applicant Address: H98 UMLAZI TOWNSHIP PO UMLAZI DURBAN 4066 | |
| 5) | Existing Licence Holder: NOT APPLICABLE ID NO. NOT APPLICABLE | | 6) | Existing Licence Holder Address: NOT APPLICABLE | |
| 7) | Type of app | lication: NEW OPERATING LICENCE | 8) | Operating Licence Number: NOTAVAILABLE | |
| 9) | Vehicle Type: MINIBUS 10 | | 10) | 1 X 15 (SEATED) + 0 (STANDING) | |
| 11) | Region: NIN | IGIZMU 2 | | | |
| 12.1 | GRIMSB' PENDLE PENDLE | Y ROAD, LEFT LEICESTÉR ROAD TO ITS JU | INCTIC JRN AF | ROUND AT CLAIRWOOD HOSPITAL GATE LEFT | |
| 12.2 | FROM RANK OPPOSITE THE RAILWAY STATION ON M35 (OLD SOUTH COAST ROAD) SOUTH TO ISIPINGO ON M35, RIGHT ALEXANDRA AVENUE, RIGHT INTO THOMAS AVENUE TO THE ISIPINGO RANK AND RETURN, RIGHT INTO CHURCH LANE, LEFT OLD MAIN ROAD, BECOMING OLD SOUTH COAST ROAD TO RANK AT REUNION STATION | | | | |
| 12.3 | AND RET | TURN, RIGHT INTO THOMAS AVENUE, RIGH NG OLD SOUTH COAST ROAD TO RANK AT | IT INT | | |
| 12.4 | R102/ PF EAST TO |) ITS JUNCTION WITH JOYNER ROAD, RIGH | Y ON IT JOY | H TO ITS JUNCTION WITH R102 LEFT INTO R102 TO ITS JUNCTION WITH THE AVENUE 'NER ROAD, RIGHT TO ITS JUNCTION WITH RANK ALONG R102, OLD SOUTH COAST ROAD. | |
| 12.5 | PROSPE LEFT IN ITS JUNG | CTON ROAD, ACROSS THE FREEWAY ON ITO AVENUE EAST TO ITS JUNCTION WITH | R102 T Joyne | TO ITS JUNCTION WITH R102, LEFT INTO R102/ TO ITS JUNCTION WITH THE AVENUE EAST, ER ROAD, CONTINUE ONTO JOYNER ROAD TO DAD, RETURN TO THE RANK ALONG R102, OLD | |

2)

4)

6)

8)



GAZETTE

LGKZNG27-2018-OCT

REGION: ALL

Gazette Number: LGKZNG27-2018-OCT

Existing Licence Holder Address:

Operating Licence Number:

Applicant Address:

KWA-ZULU NATAL

159 GLEN ROAD **MOUNTCLAIR** KWAZULU NATAL

LGKZN1203000807

4004

P O UMLAZI **DURBAN**

F 378 UMLAZI T/SHIP

Application Number: APP0104323

3) Applicant: BB MKHIZE ID NO. 5504080372085

Association: UMLAZI NORTH TAXI OWNERS

ASSOCIATION

5) Existing Licence Holder: L MKHIZE

ID NO. 5006270346085

Type of application: RENEWAL AND NORMAL

9)

TRANSFER

Vehicle Type: MINIBUS 10) 1 X 15 (SEATED) + 0 (STANDING) 11) Region: NINGIZMU 2

12.1 FROM APPROVED TAXI RANK UMLAZI STATION NORTH SIDE ALONG SOKESIMBONE ROAD, TURN LEFT INTO KING DINGANE LEFT INTO SIBUSISO MDAKANE ROAD BECOMING ROAD R1902, PICK AND 'DROP, TURN LEFT INTO PRINCE MCWAYIZENI AND TURN LEFT INTO ISIPINGO OLD MAIN ROAD LEFT TO APPROVED TAXI RANK AT ALEXANDRA ROAD, LEFT INTO CHURCH LANE, TURN RIGHT INTO NWABI ROAD BACK TO ISIPINGO OLD MAIN ROAD AND PROCEED TO UMLAZI TAXI RANK ALONG THE SAME ROUTE IN REVERSE.

12.2 CHARTER SERVICE

FROM UMLAZI NORTH TAXI RANK TO POINTS WITHIN THE PROVINCE OF KWAZULU NATAL AND RETURN. (NB ONLY FOR INDEFINITE PERMITS / OL)

12.3 FROM APPROVED TAXI RANK UMLAZI STATION NORTH SIDE INTO SOKESIMBONE ROAD LEFT INTO KING DINGANE BORABORA TURN AROUND TO KING DINGANE, LEFT INTO SIBUSISO MDAKANE ROAD R1902 PICK N' DROP LEFT INTO MANGOSUTHU HIGH WAY PICK 'N DROP LEFT INTO PRINCE MSHIYENI MEMORIAL HOSPITAL, BACK TO MANGOSUTHU HIGHWAY, LEFT INTO R102, RIGHT INTO M4, LEFT INTO MOORE ROAD RIGHT INTO WARWICK AVENUE, TURN RIGHT TO WEST STREET DROP PASSENGERS ALONG WEST STREET RIGHT INTO POINT ROAD RIGHT INTO FISHER STREET, RIGHT INTO SHEPSTONE STREET, LEFT INTO PINE STREET, RIGHT INTO FIELD STREET, LEFT INTO QUEEN STREET TAXI RANK AND PROCEED TO QUEEN STREET RANK.

FROM QUEEN STREET, RIGHT INTO RUSSELL STREET, LEFT INTO LEOPOLD STREET, LEFT INTO MARKET ROAD, INTO THE SERVICE ROAD BEHIND THE ENGLISH MARKET, AND PROCEED TO THE TAXI RANK.

RETURN

FROM QUEEN STREET TAXI RANK, RIGHT INTO RUSSELL STREET, LEFT INTO LEOPOLD STREET, LEFT INTO MARKET ROAD, INTO WILLIAMS ROAD, LEFT INTO MOORE ROAD, INTO INKOSI ALBERT LUTHULI FREEWAY (M4), AND PROCEED TO UMLAZI ALONG THE FORWARD ROUTE IN REVERSE.

FROM WARWICK AVENUE TAXI RANK, LEFT INTO WEST STREET, RIGHT INTO WILLIAMS ROAD, LEFT INTO MOORE ROAD, INTO INKOSI ALBERT LUTHULI FREEWAY (M4), AND PROCEED TO UMLAZI ALONG THE FORWARD ROUTE IN REVERSE NB:NO PICKING UP OF PASSENGERS IN THE CBD ON THE INWARD JOURNEY AND NO DROPPING OFF ON THE OUTWARD JOURNEY.



LGKZNG27-2018-OCT

REGION: ALL

12.4 FROM APPROVED TAXI RANK UMLAZI STATION NORTH SIDE SOKESIMBONE ROAD, LEFT INTO KING DINGANE, BORABORA TURN TO KING DINGANE INTO SIBUSISO MDAKANE ROAD BECOMING ROAD R1902, PICK 'N DROP, JOINING SOUTH COAST ROAD, EDWIN SWALES VC DRIVE, M7 RIGHT INTO SARNIA ROAD PASS ROSSBURGH, RIGHT TURN UMBILO ROAD RIGHT TURN GALE STREET TURN RIGHT INTO DALTON ROAD TO APPROVED TAXI STOP IN DALTON ROAD.

RETURN.

FROM DALTON ROAD, TURN RIGHT INTO WILLIAMS ROAD, INTO SYDNEY ROAD, INTO SARNIA, UMBILO ROAD, INTO EDWIN SWALES VC DRIVE (M7), RIGHT INTO SOUTH COAST ROAD, INTO MANGOSUTHU HIGHWAY (M30), RIGHT INTO ROAD 1902 INTO SIBUSISO MDAKANE AND PROCEED AS PER FORWARD ROUTE IN REVERSE TO UMLAZI TAXI RANK AT UMLAZI STATION NORTH SIDE.

- 12.5 FROM APPROVED TAXI RANK UMLAZI STATION NORTH SIDE SOKESIMBONE ROAD TURN LEFT KING DINGANE, BORABORA ROAD TURN AROUND BACK INTO KING DINGANE LEFT INTO SIBUSISO MDAKANE ROAD BECOMING ROAD R1902 PICK 'N DROP, TURN LEFT INTO PRINCE MCWAHYENZI AND TURN LEFT INTO ISIPINGO OLD MAIN ROAD, TURN RIGHT INTO RANA ROAD, TURN RIGHT INTO R102 TURN LEFT INTO PROSPECTION INDUSTRIAL AREA, PICK UP AND SET DOWN AND RETURN TO UMLAZI NORTH TAXI RANK ALONG THE SAME ROUTE IN REVERSE.
- FROM APPROVED TAXI RANK UMLAZI STATION NORTH SIDE SOKESIMBONE TURN LEFT KING DINGANE BORABORA TURN AROUND BACK TO KING DINGANE LEFT SIBUSISO MDAKANE ROAD BECOMING ROAD R1902 PICK 'N DROP TURN LEFT MANGOSUTHU HIGHWAY PICK 'N DROP PRINCE MSHIYENI MEMORIAL HOSPITAL TURN LEFT TO R102 UMBILO ROAD, BEREA ROAD AND PROCEED INTO AND ALONG THE WESTERN FREEWAY (N3) TURN LEFT INTO M13 AND TURN LEFT INTO RICHMOND ROAD, TURN RIGHT INTO ALEXANDRA ROAD, CLARK ROAD RIGHT INTO MOSS ROAD RIGHT INTO ALEXANDRA ROAD TO APPROVED TAXI STOP IN SWANFIELD ROAD, WESTMED, AND RETURN ALONG THE SAME ROUTE TO UMLAZI NORTH TAXI RANK IN REVERSE.



LGKZNG27-2018-OCT

| | Province of KwaZulu-Natal | | REGION: ALL | | |
|------|---|---|---|--|--|
| 1) | Application Number: APP0104327 | 2) | Gazette Number: LGKZNG27-2018-OCT | | |
| 3) | Applicant: XF THUSINI ID NO. 7602145646085 Association: NQUTHU DISTRICT PIONEERS TAXI ASSOC. | 4) | Applicant Address: P.O. BOX 436 NQUTHU KWAZULU-NATAL | | |
| 5) |) Existing Licence Holder: NOT APPLICABLE ID NO. NOT APPLICABLE | | 3135 Existing Licence Holder Address: NOT APPLICABLE | | |
| 7) | Type of application: NEW OPERATING LICENCE | | Operating Licence Number: NOTAVAILABLE | | |
| 9) | Vehicle Type: MINIBUS | | 1 X 15 (SEATED) + 0 (STANDING) | | |
| 11) | Region: UMZINYATHI | | | | |
| 12.1 | | FROM NQUTHU TAXI RANK INTO AND ALONG R68 AND AND TURN RIGHT INTO P16/3 TO P32 KWABALOYI QHUDENI AND RETURN TO NQUTHU WITH ALONG THE FOWARD ROUTE IN REVERSE. | | | |
| 12.2 | FROM SIBONGILE ALONG L1993 INTO R68 AND PF | FROM SIBONGILE ALONG L1993 INTO R68 AND PROCEED INTO NQUTHU TAXI RANK AND RETURN. | | | |
| 12.3 | FROM MABULULWANE SUB TAXI RANK INTO AND TAXI RANK AND RETURN. | FROM MABULULWANE SUB TAXI RANK INTO AND ALONG D1297 INTO R68 AND PROCEED TO NQUTHU TAXI RANK AND RETURN. | | | |
| 12.4 | | FROM KWAMBATHA TRADING STORE INTO AND ALONG D1347, RIGHT INTO P54 AND PROCEED TO NQUTHU TAXI RANK AND RETURN ALONG THE FORWARD ROUTE IN REVERSE. | | | |
| 12.5 | | FROM AUGUSTINE'S SCHOOL INTO AND ALONG D1361,RIGHT INTO R68 AND PROCEED TO NQUTHU TAXI RANK AND RETURN ALONG THE FORWARD ROUTE IN RESERVE. | | | |
| 12.6 | FROM SILUTSHANA SUB RANK INTO AND ALONG THE FORWARD ROUTE IN RESERVE | FROM SILUTSHANA SUB RANK INTO AND ALONG R68 TO NQUTHU TAXI RANK AND RETURN ALONG THE FORWARD ROUTE IN RESERVE | | | |
| 12.7 | FROM HLATHI DAM SUB RANK INTO AND ALONG F FORWARD ROUTE IN RESERVE. | FROM HLATHI DAM SUB RANK INTO AND ALONG R68 TO NQUTHU TAXI RANK AND RETURN ALONG THE FORWARD ROUTE IN RESERVE. | | | |
| 12.8 | FROM ISANDLWANA SUB RANK INTO AND ALONG P58,TURN LEFT INTO R68 AND PROCEED TO NQUTHU TAXI RANK AND RETURN ALONG THE FORWARD ROUTE IN REVERSE. | | | | |
| 12.9 | | FROM NCEPHENI SUB TAXI RANK INTO AND ALONG P58, TURN INTO R68 AND PROCEED TO NQUTHU TAXI RANK AND RETURN ALONG THE FORWARD ROUTE IN RESERVE. | | | |
| 12.1 | FROM MABULULWANE SUB TAXI RANK INTO AND TAXI RANK AND RETURN. | FROM MABULULWANE SUB TAXI RANK INTO AND ALONG D1297 INTO R68 AND PROCEED TO NQUTHU TAXI RANK AND RETURN. | | | |
| 12.1 | 1 FROM HLAZAKAZI SUB TAXI RANK INTO AND ALOI RANK AND RETURN. | FROM HLAZAKAZI SUB TAXI RANK INTO AND ALONG D1362, INTO R68 AND PROCEED TO NQUTHU TAXI | | | |
| 12.1 | 2 FROM MBOKODWE TO NQUTHU INTO AND ALONG AND RETURN. | 3 L1992, | INTO R68 PROCEED TO NQUTHU TAXI RANK | | |
| 12.1 | FROM GRACE SUB RANK INTO AND ALONG P53 TO | O NQUT | HU TAXI RANK AND RETURN. | | |
| 12.1 | FROM GRACE SUB RANK, INTO AND ALONG P54, I NZIMANDE MINE AND RETURN. | INTO R3 | 34, RIGHT INTO P251 AND PROCEED TO | | |
| 12.1 | FROM GRACE SUB RANK, INTO AND ALONG P54, INTO R34, RIGHT INTO P251 AND PROCEED TO NZIMANDE MINE AND RETURN. | | | | |
| 12.1 | FROM GRACE SUB RANK TO MONDLO ALONG P41 | 11 AND | RETURN. | | |
| 12.1 | | FROM GRACE SUB RANK TO DUNDEE, INTO AND ALONG P54, LEFT INTO AND ALONG P34-2, INTO P33 INTO VICTORIA STREET, RIGHT INTO SMITH STREET, INTO THE DUNDEE TAXI RANK AND RETURN. | | | |
| 12.1 | | FROM GRACE SUB RANK TO KINGSLEY, INTO AND ALONG P54 TO BLOODRIVER, LEFT INTO P34-2, INTO P33, LEFT INTO KINGSLEY, INTO AN APPROVED TAXI RANK AND RETURN. | | | |
| 12.1 | FROM NQUTHU TAXI RANK TO POINT WITHIN THE PROVINCE OF KZN ONLY. NO PICKING UP OR SETTING DOWN OF PASSENGERS EN ROUTE. | | | | |
| 12.2 | FROM NQUTHU TAXI RANK TO NONDWENI TAXI R THE FORWARD ROUTE IN REVERSE.(PICKING UP | | | | |



LGKZNG27-2018-OCT

REGION: ALL

1 FROM NQUTHU TO EMONDLO TAXI RANK ALONG P54,TURN OFF AT MASONDO CROSSING WHICH BECOMES R9 PICKING UP AND DROPPING OFF EN ROUTE AND RETURN ALONG THE FORWARD ROUTE IN REVERSE.

2)



GAZETTE

LGKZNG27-2018-OCT

REGION: ALL

1) Application Number: APP0104331

3) Applicant: TL MYENDE ID NO. 5812195285088

Association: UMZINTO TAXI OWNERS ASSOCIATION

5) Existing Licence Holder: NOT APPLICABLE ID NO. NOT APPLICABLE

7) Type of application: NEW OPERATING LICENCE

9) Vehicle Type: MINIBUS11) Region: UGU-OGWINI

4) Applicant Address:

PO BOX 11088
UMZINTO
4200

6) Existing Licence Holder Address:

NOT APPLICABLE

8) Operating Licence Number: LKNKZN0114627

Gazette Number: LGKZNG27-2018-OCT

10) 1 X 12 (SEATED) + 0 (STANDING)

12.1 UMZINTO TO DURBAN

DEPART FROM UMZINTO TAXI RANK, TURN LEFT INTO UMZINTO OLD MAIN ROAD, TURN LEFT INTO PARK RYNIE – UMZINTO ROAD, TURN LEFT INTO R6129 (PARK RYNIE IXOPO ROAD), TURN LEFT INTO R104, THEN INTO N2 FREEWAY NORTH BOUND, TURN LEFT INTO JOYNER ROAD, TURN RIGHT INTO JEFFELS ROAD, DROP OFF POINT AT THE INTERSECTION OF PROSPECTION ROAD, TURN RIGHT INTO OLD SOUTH COAST ROAD, TURN LEFT INTO PRINCE MCWAYIZENI DRICE, DROP OFF POINT EZIMBUZINI TAXI RANK, PROCEED ALONG PRINCE MCWAYIZENI DRIVE, TURN RIGHT INTO MANGOSUTHU HIGHWAY, DROP OFF POINT AT THE UMLAZI TEHUIS HOTEL ENTRANCE, PROCEED ALONG SOUTH COAST ROAD, DROP OFF POINT AT S.J.SMITH HOSTEL ENTRANCE, PROCEED ALONG THE SOUTH COAST, DROP OFF POINT AT MEREBANK RAILWAY STATION, PROCEED ALONG SOUTH COAST ROAD, THEN TURN LEFT INTO EDWIN SWALES VC DRIVE, PROCEED TO UMBILO ROAD DROP OFF POINT AT KING EDWARD ENTRANCE, PROCEED ALONG UMBILO ROAD THEN TURN RIGHT INTO GALE STREET, TURN LEFT INTO WARWICK AVENUE, TURN RIGHT INTO THE RANK NO 2900-293 AND OFFLOAD PASSENGERS.

(RETURN JOURNEY)

DEPART FROM THE TAXI RANK 290-293 WARWICK AVENUE, DURBAN, TURN LEFT INTO WEST STREET, TURN RIGHT INTO PARK STREET AT THE INTERSECTION WITH SMITH STREET, TURN RIGHT INTO SOUTHERN FREEWAY (M4), LEFT INTO THE N2 SOUTH BOUND, PROCEED STRAIGHT, TURN LEFT INTO THE R100, TURN RIGHT INTO R120, DROP OFF POINT AT THE GJ CROOKES HOSPITAL ENTRANCE, PRO 1. UMZINTO TO DURBAN

(FORWARD JOURNEY)

DEPART FROM UMZINTO TAXI RANK, TURN LEFT INTO UMZINTO OLD MAIN ROAD, TURN LEFT INTO PARK RYNIE – UMZINTO ROAD, TURN LEFT INTO R6129 (PARK RYNIE IXOPO ROAD), TURN LEFT INTO R104, THEN INTO N2 FREEWAY NORTH BOUND, TURN LEFT INTO JOYNER ROAD, TURN RIGHT INTO JEFFELS ROAD, DROP OFF POINT AT THE INTERSECTION OF PROSPECTION ROAD, TURN RIGHT INTO OLD SOUTH COAST ROAD, TURN LEFT INTO PRINCE MCWAYIZENI DRICE, DROP OFF POINT EZIMBUZINI TAXI RANK, PROCEED ALONG PRINCE MCWAYIZENI DRIVE, TURN RIGHT INTO MANGOSUTHU HIGHWAY, DROP OFF POINT AT THE UMLAZI TEHUIS HOTEL ENTRANCE, PROCEED ALONG SOUTH COAST ROAD, DROP OFF POINT AT S.J.SMITH HOSTEL ENTRANCE, PROCEED ALONG THE SOUTH COAST, DROP OFF POINT AT MEREBANK RAILWAY STATION, PROCEED ALONG SOUTH COAST ROAD, THEN TURN LEFT INTO EDWIN SWALES VC DRIVE, PROCEED TO UMBILO ROAD DROP OFF POINT AT KING EDWARD ENTRANCE, PROCEED ALONG UMBILO ROAD THEN TURN RIGHT INTO GALE STREET, TURN LEFT INTO WARWICK AVENUE, TURN RIGHT INTO THE RANK NO 2900-293 AND OFF LOAD PASSENGERS



LGKZNG27-2018-OCT

REGION: ALL

12.2 UMZINTO TO BHIZANA AND RETURN:

DEPART FROM UMZINTO TAXI RANK, TURN LEFT AT UMZINTO OLD MAIN ROAD, TURN LEFT ESPERANZA SEZELA ROAD AND TURN RIGHT INTO FREEWAY SOUTHBOUND UNTIL THE END OF THE FREEWAY PROCEED ALONG R61 DIRECT TO BHIZANA TAXI RANK.
RETURN:

DEPART FROM BHIZANA TAXI RANK AND TURN RIGHT INTO R61 FREEWAY PROCEED STRAIGHT UNTIL BEGINNING OF THE N2 FREEWAY NORTH BOUND AT SOUTHBROOM PROCEED ALONG THE N2 FREEWAY, TURN LEFT AT THE SEZELA INTERSECTION, TURN LEFT AGAIN INTO ESPERANZA SEZELA ROAD, OFF LOAD AT BURTON AND OFF LOAD AT NYUSWA, OFF LAOD AT KWA SHABALALA, OFF LOAD AT GILBHEN, OFF LOAD AT NDLOVIN AND OFF LOAD AT MAHLUBI STORE, OFF LOAD AT BHINIVA, OFF LOAD AT EPULANGWEN, OFF LOAD AT CHIBINI, OFF LOAD AT ESPERANZA, OFF LOAD AT ENGINE MOTOR GARAGE, OFF LOAD AT FNB BANK, OFF LOAD AT KISMET STORE AND OFF LOAD AT CHECKOUT STORE, PASS ROBOT TURN RIGHT AT UMZINTO TAXI RANK AND RETURN.

12.3 4. UMZINTO TO MALANGENI AREA (FORWARD JOURNEY)

DEPART FROM THE UMZINTO TAXI RANK, TURN LEFT INTO THE UMZINTO OLD MAIN ROAD, DROP OFF AND PICK UP PASSENGERS AT STANDARD AND FIRST NATIONAL BANKS, TURN LEFT INTO ESPERANZA SEZELA ROAD, DROP AND PICK UP PASSENGERS AT UMZINTO STATION, PROCEED ALONG THE SAME ROAD, DROP AND PICK UP PASSENGERS AT ESPERANZA OLD MILL, DROP AND PICK UP PASSENGERS AT DRIFT STORE, PROCEED ALONG THE SAME ROAD, DROP AND PICK UP PASSENGERS AT D13 INTERSECTION (PLANGWENI), PROCEED ALONG THE SAME ROAD, DROP AND PICK UP PASSENGERS AT EZIMANGWENI, DROP OFF AND PICK UP PASSENGERS AT BENEVA INTERSECTION, DROP AND PICK UP PASSENGERS AT AMAHLUBI STORE (KWAHLANTI), DROP OFF AND PICK UP PASSENGERS AT KWAJIJI INTERSECTION, DROP AND PICK UP PASSENGERS AT NDLOVINI, DROP OFF AND PICK UP PASSENGERS AT GLIBENI INTERSECTION, DROP OFF AND PICK UP PASSENGERS AT SHABALALA POINT, PROCEED ALONG THE SAME ROAD, DROP AND PICK UP AT N2 ON RAMP, PROCEED INTO R102 ROAD, DROP OFF AT N2 SEZELA OFF-RAMP, PROCEED ALONG R102 DROP OFF AND PICK UP PASSENGERS AT OLD SEZELA ROAD INTERSECTION, DROP OFF AND PICK UP AT THE D13 ROAD INTERSECTION, TURN LEFT INTO D13. DROP OFF AND PICK UP AT KWASHANGE LOADING ZONE, PROCEED ALONG D13 ROAD, DROP OFF AND PICK UP AT NKOMBO INTERSECTION THEN TURN RIGHT INTO AN UNNAMED ROAD, PROCEED ALONG THE SAME ROAD, DROP OFF AND PICK UP AT KWAMNGOMA TURN RIGHT INTO D13 ROAD. PROCEED ALONG THE SAME ROAD, PICK UP AND DROP OFF AT MHANGAMKHULU SCHOOL. PROCEED ALONG D13 ROAD UNTIL THE INTERSECTION WITH ESPERANZA SEZELA ROAD, CROSS OVER TO THE UNNAMED ROAD. DROP OFF AND PICK UP AT KWATHUSI, DROP OFF AND PICK UP AT MNGQUBUZENI CIRCLE, PROCEED ALONG THE UNNAMED ROAD. DROP OFF AND PICK UP AT KWAMASITHELA, TURN LEFT INTO BENEVA COMPOUND, DROP OFF AND PICK UP AT MAGUNDENYANA, DROP OFF AND PICK UP AT KWAMTHIYANE. PROCEED ALONG THE UNNAMED ROAD UNTIL BENEVA ESPARANZA SEZELA ROAD INTERSECTION, TURN LEFT INTO ESPERANZA SEZELA ROAD, DROP OFF AND PICK UP AT EZIMANGWENI. DROP OFF AND PICK UP AT PLANGWENI AND ESPERANZA SEZELA ROAD INTERSECTION (PLANGWENI), DROP OFF AND PICK UP AT ECHIBINI, DROP OFF AND PICK UP AT DRIFT STORE TURN OFF. PROCEED ALONG THE SAME ROAD, DROP OFF AND PICK UP AT ESPERANZA LD SUGAR MILL, DROPP OFF AND PICK UP AT SOMKHANDI HOSPITAL. DROP OFF AND PICK UP AT UMZINTO STATION, TURN RIGHT INTO UMZINTO OLD MAIN ROAD, DROP OFF AND PICK UP AT STANDARD BANK AND FIRST NATIONAL BANK. DROP OFF AND PICK UP AT KISMET TRADING STORE, DROP OFF AND PICK UP AT CURRY BAR, DROP OFF AD PICK UP AT CHECKOUT. PROCEED ALONG THE SAME ROAD THEN TURN RIGHT INTO UMZINTO TAXI RANK. (PICK UP ARE SUBJECT TO CONDITION 3 BELOW)



LGKZNG27-2018-OCT

REGION: ALL

12.4 UMZINTO TO KELSO

DEPART FROM UMZINTO TAXI RANK, TURN LEFT UMZINTO OLD MAIN ROAD, TURN LEFT INTO ESPERANZA SEZELA ROAD PROCEED, TURN LEFT INTO D13 ROAD, PROCEED, TURN LEFT INTO R102, DROP OFF AND PICK UP AT SELBOURNE HOTEL GOLF CLUB, DROP AND PICK UP AT UMDONI PARK ENTRANCE, PROCEED AT TEA GARDEN, DROP OFF AND PICK UP AT AIRES NURSERY TURN OFF, PROCEED ALONG R102, DROP OFF AND PICK UP AT KELSO CLINIC SHELTER, PROCEED AND TURN RIGHT INTO KELSO STATION ROAD, DROP OFF AND PICK UP AT THE STATION, PROCEED ALONG THE SAME ROAD AT HAPPY WANDERERS CARAVAN PARK CIRCLE, DROP OFF AND PICK UP AT ABRAMS TURN OFF, PROCEED ALONG R102, DROP OFF AND PICK UP AT ABRAMS FARM, TURN OFF, PROCEED ALONG R102, DROP OFF AND PICK UP AT ELLINGHAM ESTATE HOLIDAY RESORT, PROCEED, DROP OFF AND PICK UP AT HALFWAY SERVICE STATION, PROCEED RIGHT INTO R612, PROCEED STRAIGHT TO PARK RYNIE STATION, DROP OFF AND PICK UP PASSENGERS

RETURN JOURNEY

DEPART FROM PARK RYNIE STATION, TURN LEFT INTO R612, DROP OFF AND PICK UP PASSENGERS, AT PARK RYNIE SERVICE STATION, TURN LEFT INTO R102, DROP OFF AND PICK UP PASSENGERS AT ABRAMS FARMS, PROCEED ALONG R102, DROP OFF AND PICK UP PASSENGERS AT KELSO STATION ROAD, TURN OFF PROCEED ALONG R102, DROP OFF AND PICK UP PASSENGERS AT THE CLINIC SHELTER, DROP OFF AND PICK UP PASSENGERS AT PENNINGTON TEA GARDENS, TURN OFF, PROCEED, TURN RIGHT INTO D13 ROAD, DROP OFF AND PICK UP PASSENGERS AT NKOMBO POINT, PROCEED ALONG D13 ROAD, AT INTERSECTION, TURN RIGHT INTO SEZELA ESPERANZA ROAD, TURN RIGHT AGAIN INTO OLD MAIN ROAD UMZINTO AND TURN RIGHT INTO UMZINTO TAXI RANK

12.5 UMZINTO TO PORT ST. JOHNS (FORWARD JOURNEY)

DEPART FROM UMZINTO TAXI RANK, TURN LEFT UMZINTO OLD MAIN ROAD, TURN LEFT INTO ESPERANZA SEZELA ROAD, TURN RIGHT INTO N2 FREEWAY SOUTH BOUND, UNTIL END OF FREEWAY, PROCEED ALONG R61, DIRECT TO PORT ST. JOHNS MUNICIPALITY TAXI RANK.

(RETURN JOURNEY)

DEPART FROM PORT ST. JOHNS TAXI RANK, TURN RIGHT INTO R61, PROCEED STRAIGHT UNTIL THE BEGINNING OF N2 FREEWAY NORTH BOUND, AT SOUTH BROOM, PROCEED ALONG THE N2 FREEWAY, TURN LEFT AT THE SEZELA INTERCHANGE, TURN LEFT AGAIN INTO ESPERANZA SEZELA ROAD, OFF LOAD AT BURTON POINT AND OFF LOAD PASSENGERS AT NUSWA TURN OFF, OFF LOAD AT SHABALALA POINT, OFF LOAD AT GILIBHENI, OFF LOAD PASSENGERS AT NDLOVINI, OFF LOAD PASSENGERS AT PULANGWENI, OFF LOAD PASSENGERS AT CHIBINI, OFF LOAD PASSENGERS AT ESPERANZA, OFF LOAD AT ENGEN GARAGE, OFF LOAD AT FNB AND STANDARD BANK, OFF LOAD PASSENGERS AT KISMET STORE, TURN RIGHT AT UMZINTO TAXI RANK, OFF LOAD PASSENGERS.

12.6 9. UMZINTO TO PORT SHEPSTONE

FROM UMZINTO TAXI RANK, TURN LEFT INTO OLD MAIN ROAD, TURN LEFT INTO ESPERANZA TO SEZELA ROAD, TURN RIGHT TO (N2) SOUTH BOUNDARY, TURN LEFT INTO R102, DROP OFF ONLY AT HIBBERDENE ALONG R102, DROP OFF ONLY, AT THE INTERSECTION OF R102 PAIRVIEW MISSION UMZUMBE ROAD, DROP OFF ONLY AT THE INTERSECTION OF R102 AND UMZUMBE STATION ROAD, DROP OFF MELVILLE ROAD INTERSECTION AND R102, DROP OFF ONLY AT SOUTH PORT, TURN OFF ALONG R102, DROP OFF ONLY AT THE SEA PARK ALONG R102, TURN RIGHT INTO AKIEN STREET, TURN LEFT INTO NELSON MANDELA DRIVE, TURN RIGHT INTO RYDER ROAD, PROCEED INTO THE RANK, OFFLOAD AND PICK UP.

RETURN JOURNEY.

FROM PORT SHEPSTONE TAXI RANK, INTO RYDER ROAD, TURN LEFT INTO SHEPSTONE STREET, TURN RIGHT INTO REYNOLD STREET, TURN RIGHT INTO COLLEY STREET, TURN LEFT INTO BAZLEY STREET, LEFT AGAIN INTO R102, TURN RIGHT AGAIN IN N2 FREEWAY NORTH BOUNDARY, TURN LEFT INTO ESPERANZA SEZELA RAOD, DROP OF AT BURTON INTERSECTION OF ESPERANZA SEZELA AND R102, DROP OFF AT KWA NYUSWA AT SHABALALA, DROP OFF AT GLIBHENI DROP OFF AT KWAJIJI JUNCTION, TURN RIGHT INTO UMZINTO OLD MAIN ROAD, TURN RIGHT INTO UMZINTO TAXI RANK AND OFF LOAD PASSENGERS.



LGKZNG27-2018-OCT

REGION: ALL

12.7 UMZINTO TO SCOTTBURGH & RETURN.

DEPART FROM UMZINTO TAXI RANK, TURN LEFT INTO UMZINTO OLD MAIN ROAD, TURN LEFT INTO UMZINTO PARK RYNIE ROAD, DROP OFF AND PICK UP AT UMZINTO SECONDARY SCHOOL POINT, TURN LEFT INTO COURT ROAD DROP OFF AND PICK UP AT OK FOOD MARKET PROCEED AND TURN LEFT INTO R612 DROP OFF AND PICK UP AT UMZINTO PRISON, PROCEED ALONG R612 PICK UP AND DROP OFF AT KWAMELHLOENTOMBI POINT, PROCEED PICK UP AND DROP OFF AT KWA SMITH TURN OFF, PROCEED PICK UP AND DROP OFF AT ELLINGHAM ESTATES TURN OFF, PROCEED ALONG R612, PICK UP AND DROP OFF AT PENNY ROAD (PARK HILL GARAGE) PROCEED ALONG THE SAME ROAD PICK UP AND DROP OFF AT KARIMS LANE, PICK UP AND DROP OFF AT HOME AFFAIRS TURN OFF, DROP OFF AND PICK UP AT CAFÉ ERICA AND TOTAL GARAGE POINT, DROP OFF AND PICK UP AT RAILWAY STATION, DROP OFF AND PICK UP AT CONVENT ROAD TURN OFF, PROCEED ALONG FIRST STREET PARK RYNIE TURN LEFT INTO MAIN STREET, BEACH ROAD, DROP OFF AND PICK AT THE PILLAY MARKET, PROCEED ALONG MAIN STREET AT THE INTERSECTION TURN RIGHT INTO R102 DROP OFF AND PICK UP AT MONTANA POINT, PROCEED ALONG R102 DROP OFF AT SCOTTBURGH MALLTURN OFF, DROP OFF AND PICK UP AT GJ CROOKES HOSPITAL, PROCEED ON THE SAME ROAD INTO SCOTTBURGH TAXI RANK.

12.8 UMZINTO TO DUMISA.

FORWARD JOURNEY.

FROM UMZINTO TAXI RANK, TURN RIGHT INTO UMZINTO OLD MAIN, TURN LEFT INTO RIVERSIDE PARK, DROP OFF AND PICK UP PASSENGERS AT THE PARKING AREA, PROCEED TO THE UMZINTO OLD MAIN ROAD AND TURN LEFT, ALONG THE MAIN ROAD, DROP OFF AND PICK UP PASSENGERS AT TEMPLE ROAD, DROP OFF AND PICK UP PASSENGERS AT HAZELWOOD STORE, PROCEED ALONG THE OLD MAIN ROAD, TURN LEFT INTO D153 ROAD, PROCEED ALONG THE D153 ROAD, THEN DROP OFF AND PICK UP AT KARIMS, PROCEED ALONG D153 ROAD, DROP OFF AND PICK UP AT OQALWENI, PROCEED ALONG THE D153 ROAD THEN DROP OFF AND PICK UP PASSENGERS AT GODENI, DROP OFF AND PICK UP PASSENGERS AT KWA MAKHANYA, PROCEED ALONG THE SAME D153, DROP OFF AND PICK UP AT KWA NGCOBO, PROCEED ON THE SAME ROAD, DROP OFF AND PICK UP AT KWANTOBELA STORE, DROP OFF AND PICK UP PASSENGERS AT KWAMVUBU ESIQIWINI, PROCEED ALONG THE SAME ROAD, DROP AND PICK UP PASSENGERS AT KWAMVUBU ESIQIWINI, PROCEED ALONG THE SAME ROAD, DROP AND PICK UP PASSENGERS AT KWADUMISA ERINGINI.

FORWARD JOURNEY.

PICK UP AND DROP OFF PASSENGERS AT KWADUMISA ERINGINI, PROCEED ALONG D153 ROAD, PICK UP AND DROP AT KWAMBULU ESIQIWINI, PROCEED ALONG THE SAME ROAD, PICK UP AND DROP OFF PASSENGERS AT KWANTOBELA STORE PROCEED, PICK UP AND DROP OFF PASSENGERS AT KWANGCOBO STORE, PROCEED ALONG THE SAME ROAD, PICK UP AND DROP OFF PASSENGERS AT EDIPHWINI RANK, PROCEED ALONG THE SAME ROAD, PICK UP AND DROP OFF PASSENGERS AT KWAMAKHANYA, PROCEED PICK UP AND DROP OFF PASSENGERS AT KWAMALUNGISA, PROCEED PICK UP AND DROP OFF AT OQALWENI, PROCEED AND PICK PASSENGERS AT KARIMS, PROCEED ALONG THE SAME ROAD (D153), TURN RIGHT INTO UMZINTO OLD MAIN ROAD, PICK UP AND DROP OFF PASSENGERS AT HAZELWOOD STORE, PROCEED ALONG THE SAME ROAD, PICK UP AND DROP OFF PASSENGERS AT TEMPLE ROAD, PROCEED ALONG THE OLD MAIN ROAD, TURN RIGHT INTO RIVERSIDE PARK PARKING AREA, DROP OFF AND PICK UP PASSENGERS AND RETURN INTO UMZINTO OLD MAIN ROAD, TURN LEFT INTO UMZINTO TAXI RANK.



LGKZNG27-2018-OCT

| | Transport | | OCI |
|------|---|--|---|
| | Province of KwaZulu-Natal | | REGION: ALL |
| 1) | Application Number: APP0104339 | 2) | Gazette Number: LGKZNG27-2018-OCT |
| 3) | Applicant: TZ BUTHELEZI ID NO. 6002130680085 Association: VRYHEID TAXI ASSOCIATION | 4) | Applicant Address: P.O BOX 239 VRYHEID |
| | | | 3100 |
| 5) | Existing Licence Holder: NOT APPLICABLE ID NO. NOT APPLICABLE | 6) | Existing Licence Holder Address: NOT APPLICABLE |
| 7) | Type of application: NEW OPERATING LICENCE | 8) | Operating Licence Number: LGKZN0803000756 |
| 9) | Vehicle Type: MINIBUS | 10) | 1 X 15 (SEATED) + 0 (STANDING) |
| 11) | Region: ZULULAND | | |
| 12.1 | FROM VRYHEID PLAZA TAXI RANK TO MSAHWENI VRYHEID INTO STRETCH CRESCENT ROAD, TURN P274, CONTINUE AND PASS MNYATHI POST OFFICAND RETURN. | N LEFT I | NTO R69, CONTINUE AND TURN RIGHT INTO |
| 12.2 | PROM BHEKUZULU TAXI RANK TO VRYHEID PLAZ. RIGHT INTO STRETCH CRESCENT, CONTINUE WI STREET,CONTINUE WITH SAME ROAD AND TURN SAME ROAD AND TURN LEFT INTO SOUTH STREE RIGHT INTO STRETCH CRESCENT AND TURN LEF | TH THE LEFT IN T, CON | SAME ROAD AND JOIN CHURCH NTO WEST STREET, CONTINUE WITH THE TINUE WITH THE SAME ROAD AND TURN |
| 12.3 | FROM RAILWAY STATION, TURN RIGHT INTO STRI AND TURN RIGHT INTO N11 INTO LAINGSNEK STR AGAIN INTO PIENAAR STREET, IN VOLKRUST, THE PASSING GREYLINGSTAD THEN RIGHT TO R51 PA TURN LEFT TO M2 WEST,TURN INTO RISSIK STRE STREET,TAXI RANK IN JOHANNESBURG, AND RET | REET, LE EN CON ASSING EET, INT | EFT INTO JOUBERT STREET, THÉN RIGHT ITINUE WITH R23 PAST STANDERTON, BALFOUR TO JOIN N3 PASSING HEIDELBERG O DE VILLIERS, INTO WANDERERS |
| 12.4 | VRYHEID TO LADYSMITH | | |
| | FROM VRYHEID PLAZA TAXI RANK INTO CHURCH WITH SAME ROAD PASS DUNDEE JOIN R602 PASS JOIN N11 AND CONTINUE WITH THE SAME ROAD I RETURN USING THE SAME ROUTE | S GLEN | COE, CONTINUE WITH THE SAME ROAD AND |
| 12.5 | FROM VRYHEID PLAZA TAXI RANK INTO STRETCH WITH THE SAME ROAD, TURN RIGHT INTO R618, F INTO R66, PROCEED ALONG R66 INTO NONGOMA | PASS NO | GOME POLICE STATION THEN TURN RIGHT |
| 12.6 | FROM VRYHEID PLAZA TO PONGOLA. | | |
| | FROM VRYHEID PLAZA TAXI RANK INTO STRETCH R69, PASS LOUWSBURG, CONTINUE ALONG R69 T REACHING PONGOLA TAXI RANK, AND RETURN. | | |
| | RETURN JOURNEY: SAME AS FORWARD. | | |
| 12.7 | VRYHEID PLAZA TO HLOBANE. | | |
| | FROM VRYHEID PLAZA TAXI RANK INTO STRETCH RIGHT INTO P49 AND PROCEED TO HLOBANE TAX | | |
| | | | |



LGKZNG27-2018-OCT

REGION: ALL

12.8 VRYHEID TO NQUTHU.

FROM VRYHEID TAXI RANK INTO CHURCH STREET AND JOIN R34,CONTINUE WITH THE SAME ROAD AND TURN LEFT AT BLOOD RIVER INTO P54,CONTINUE WITH THE SAME ROAD AND TURN LEFT INTO NQUTHU TAXI RANK.

RETURN JOURNEY: SAME AS FORWARD JOURNEY.

FROM VRYHEID PLAZA TAXI RANK INTO CHURCH STREET THEN TURN LEFT INTO EAST STREET AND JOIN R34 CONTINUE WITH THE SAME ROAD AND TURN RIGHT INTO P463 CONTINUE WITH THE SAME ROAD INTO EMONDLO AND CONTINUE PASS MONDLO AND TURN LEFT INTO P54 CONTINUE WITH THE SAME ROAD AND TURN LEFT INTO NQUTHU TAXI RANK.

RETURN JOURNEY SAME AS FORWARD JOURNEY.

12.9 VRYHEID TO NKANDLA.

FROM VRYHEID PLAZA TAXI RANK INTO CHURCH STREET,AND JOIN R34,CONTINUE WITH THE SAME ROAD AND TURN LEFT INTO P54 AT BLOODRIVER,CONTINUE WITH THE SAME ROAD PASS NQUTHU CONTINUE WITH THE SAME ROAD AND TURN RIGHT INTO FORT LUWIS,CONTINUE WITH THE SAME ROAD UNTIL NKANDLA TAXI RANK.

RETURN JOURNEY: SAME AS FORWARD JOURNEY.



LGKZNG27-2018-OCT

REGION: ALL

1) **Application Number: APP0104352**

3) Applicant: BJ NGCOBO **ID NO.** 4306145471089

Association: SWAYIMANA TAXI ASSOCIATION

Gazette Number: LGKZNG27-2018-OCT 2)

4) Applicant Address: 25 ADELAAR RD **EASTWOOD PMBURG** KWA ZULU NATAL

3201

5) **Existing Licence Holder: NOT APPLICABLE**

ID NO. NOT APPLICABLE

6) **Existing Licence Holder Address:**

NOT APPLICABLE

Type of application: INCREASE IN CARRYING 7) CAPACITY AND COV

9) Vehicle Type: MINIBUS

Operating Licence Number: 8) LGKZN0403001669

10) 1 X 21 (SEATED) + 0 (STANDING)

11) Region: UMGUNGUNDLOVU

12.1 SWAYIMANE TO DURBAN VIA HAMMERSDALE AND PINETOWN.

> OUTBOUND FROM: APPROVED TAXI RANK AT SWAYIMANE, LEFT INTO P423 LEFT INTO NAGEL DAM RD (MR1-3), RIGHT INTO R 103 INTO KELLY RD TO APPROVED TAXI RANK AT HAMMERSDALE DROP OFF PASSENGERS. NO PICKING UP AT HAMMERSDALE. RETURN TO R 103 RIGHT ONTO N3, LEFT AT M13 TAKE PINETOWN / WESTMEAD OFF RAMP, LEFT INTO OLD MAIN RD, RIGHT INTO MOODIE ST, RIGHT INTO HILL ST, LEFT INTO LINK RD TO APPROVED TAXI RANK AT PINETOWN. DROP OFF ONLY NO PICKING UP AT PINETOWN. INTO CHAPEL ST, RIGHT INTO CROMPTON ST, LEFT INTO M13, INTO N3, LEFT INTO M4, RIGHT INTO MARKET RD, RIGHT INTO UNIVERSITY AVE, RIGHT INTO LANCERS RD TO APPROVED RANK IN DURBAN, LANCERS RD RANK.

INBOUND FROM: LANCERS RD RANK DURBAN, LEFT INTO WARWICK AVE, LEFT ONTO N3 NORTHBOUND, TAKE CATO RIDGE OFF RAMP, RIGHT INTO R 103, LEFT INTO NAGEL DAM RD, RIGHT INTO P423 TO APPROVED TAXI RANK IN SWAYIMANE. DROP OFF ON ROADS D1017, D457, D 1019 AND D1013 IN SWAYIMANE PERMITTED.

ALTERNATIVE INBOUND ROUTE:

FROM LANCERS RD RANK DURBAN, LEFT INTO WARWICK AVE INTO N3 NORTHBOUND, TAKE OFF RAMP AT GREYTOWN RD PIETERMARITZBURG INTO R33 RIGHT INTO R614 RIGHT INTO WINDYHILL RD LEFT INTO D599 TO APPROVED TAXI RANK AT SWAYIMANE.

12.2 SWAYIMANE TO PIETERMARITZBURG

> OUTBOUND ROUTE: FROM APPROVED TAXI RANK AT SWAYIMANE INTO P423, LEFT INTO R614, LEFT INTO R33 INTO GREYTOWN RD, INTO CHURCH STREET, TURN RIGHT INTO RETIEF ST, RIGHT INTO BERG ST TO CHURCH ST RANK NO.5.

> INBOUND ROUTE: FROM CHURCH ST RANK NO 5 INTO EAST ST, INTO CHURCH ST, INTO GREYTOWN RD, INTO R33 RIGHT INTO R614 INTO P423 TO APPROVED TAXI RANK AT SWAYIMANE.



LGKZNG27-2018-OCT

REGION: ALL

1) Application Number: APP0104366

 Applicant: RM SIKOBI ID NO. 7006275602084

Association: BAMBANANI TAXI ASSOCIATION(KZN)

5) Existing Licence Holder: NOT APPLICABLE

ID NO. NOT APPLICABLE

2) Gazette Number: LGKZNG27-2018-OCT

4) Applicant Address: PO BOX 1945 MARGATE KWA-ZULU NATAL 4275

Existing Licence Holder Address:

NOT APPLICABLE

7) Type of application: NEW OPERATING LICENCE 8) Operating Licence Number: NOTAVAILABLE

9) Vehicle Type: MINIBUS 10) 1 X 13 (SEATED) + 0 (STANDING)

11) Region: UGU-OGWINI

12.1 FROM BAMBANANI TAXI RANK TO POINT WITHIN THE PROVINCE OF KZN ONLY. NO PICKING UP OR SETTING DOWN OF PASSENGERS EN ROUTE.

12.2 4 PORT EDWARD / XOLO / GCILIMA ROUTE
PORT EDWARD TAXI RANK TOWARDS XOLO ROUTE TRIBAL AREA, PORT EDWARD / IZINGOLWENI TAR
ROAD, TURN RIGHT PENDUKA TOWARDS GCILIMA AND TOWARDS MARGATE TAXI RANK PROCEED
WITH GRAVEL ROAD -PENDUKA MANZAMHLOPHE GRAVEL ROAD PROCEED PASS JABULANI STORE
D1095 GRAVEL XOLO SERVICE GRAVEL ROAD PROCEED ALONG TOWARDS GDILIMA, KWAMKHIZA
STORE - DROP OFF AND PICK UP TURN LEFT TO D1092 NKONENI, TURN AROUND AT NKONENI /
TUTUKA TAXI RANK, TURN RIGHT - OKHUSHWINI GRAVEL ROAD - THOKOTHE ROAD - SERVICE ROAD,
DELIHLAZO TAXI RANK, TURN AROUND SAME ROUTE BACK.

12.3 GCILIMA TO MARGATE GCILIMA TAXI RANK.

FROM GCILIMA R-D MARGATE, SERVICE TURN LEFT NKAMPINI-MBAMBI HIGH SCHOOL PICK UP DROP OFF MQADI STOPPING ZONE, TURN RIGHT D203- BHOKODISA, STOP AT MHLABULUNGILE SCHOOL, THANDOKUHLE STORE/SHAKA STORE DROP OFF AND PICK UP, PROCEED ALONG D203, TURN LEFT R61 TOWARDS MARGATE, TURN LEFT AT RAMSGATE TURN OFF, TURN RIGHT AT ALFORD AVENUE, TURN LEFT IN MARINE DRIVE, TURN INTO EMOYENI TAXI RANK, RETURN SAME BACK TO GCILIMA.

12.4 8.GCILIMA ROUTE TO MARGATE.

FROM GCILIMA TAXI RANK, GCILIMA ROAD, MARGATE SERVICE TURN LEFT NKAMPINI MBAMBI HIGH SCHOOL PICK UP AND DROP OFF, MQADI STOPPING ZONE TURN RIGHT D203 BHOKODISA, STOP AT MHLABULUNGILE SCHOOL, THANDOKUHLE / SHAKA STORE DROP OFF AND PICK UP, PROCEED ALONG D203, TURN LEFT AT R61 TOWARDS MARGATE, TURN LEFT AT RAMSGATE TURN OFF, TURN LEFT IN MARINE DRIVE, TURN RIGHT INTO EMOYENI TAXI RANK, AND RETURN OPPOSITE ROUTE BACK.

12.5 GCILIMA TO MARGATE

GCILIMA TAXI RANK, GCILIMA ROAD, MARGATE, SERVICE - TURN LEFT NKAMPINI - MBAMBI HIGH SCHOOL PICK UP AND DROP OFF, MQADI STOPPING ZONE, TURN RIGHT D203 - BHODISA, STOP AT MHLABULUNGILE SCHOOL, THANDOKUHLE / SHAKA STORE DROP OFF AND PICK UP PROCEED ALONG D203, TURN LEFT R61 TOWARDS MARGATE, TURN LEFT AT RAMSGATE TURN OFF, TURN RIGHT AT ALFORD AVENUE, TURN LEFT IN MARINE DRIVE, TURN RIGHT INTO EMOYENI TAXI RANK, RETURN OPPOSITE ROUTE BACK.

12.6 MVUTSHINI TO MARGATE.

FROM MVUTSHINI STAR POINTS TAXI RANK, PROCEED WITH GRAVEL ROAD TO MANKUNTSHANE PICK UP AT MBHELE BUS STOP, TURN RIGHT TO D1091 AT BANGUNI STORE PICK UP BANGUNI STORE, PROCEED THEN TURN LEFT INTO GRAVEL ROAD OATLANDS TOWARDS GAMALAKHE, TURN RIGHT INTO FASCADALE ROAD TO RAMSGATE PICK UP AND DROP OFF RAMSGATE TURN LEFT WITH R620 TO MARGATE-PROCEED WITH MARINE DRIVE TURN RIGHT TO MARGATE TAXI RANK, SAME ROUTE BACK TO MVUTSHINI.



LGKZNG27-2018-OCT

REGION: ALL

12.7 FROM MARGATE TAXI RANK TURN LEFT IN R61 MARINE DRIVE PROCEED ON THE R61 TOWARDS RAMSGATE, USE OLD RAMSGATE ROAD - ROAD AT SOUTHBROOM, TURN RIGHT INTO BUSHY VALE NO.1 PROCEED ON GRAVEL ROAD COME OUT AT BUSHY VALE NO.3 D337 - MARINA BEACH, PICK UP AT GCILIMA PHATHWA HIGH SCHOOL, TURN ON THE R102MARINA BEACH, PICK AND DROP OFF ZONE AT SOUTHBROOM, TURN LEFT ON THE R102 TO RAMSGATE, TAKE RAMSGATE TURN OFF ON TOLL ROAD, TURN RIGHT AT ALFORD AVENUE, TURN LEFT IN R61 MARINE DRIVE TURN RIGHT INTO EMOYENI TAXI RANK.

12.8 MVUSHINI ROUTE

TURN LEFT INTO MARINE DRIVE, PROCEED STRAIGHT INTO MARINE DRIVE, TURN RIGHT INTO FASCADALE ROAD TURN RIGHT INTO GRAVEL ROAD - OATSLANDS - TOWARDS GAMALAKHE, TURN RIGHT INTO D1097, TURN LEFT INTO D1091 AT BUNGANI STORE PROCEED STRAIGHT INTO GRAVEL ROAD, PICK UP AND DROP OFF AT THE STAR POINTS RANK, MVUTSHINI STOP - OFF AND PICK UP, WILTON ROAD - PROCEED LEFT STOP AT MBHELE STOP - PICK UP AND DROP OFF POINTS, TURN RIGHT MANKUTSHANE ROAD GRAVEL, TURN AROUND AT MANKUTSHANE RANK SAME ROUTE BACK TO MARGATE.

12.9 PORT TO PORT SHEPSTONE

FROM TAXI RANK TURN RIGHT IN MARINE DRIVE - R61, PROCEED WITH MARINE DRIVE TOWARDS SHELLEY BEACH, MANABA PICK UP ON MARINE DRIVE - GOLDEN MOON, DROP OFF IN MARINE DRIVE - UVONGO BUS STOP UVONGO - MARINE DRIVE PICK UP AND DROP OFF AT ST. MICHAEL-ON- SEA PROCEED MARINE DRIVE R61 TOWARDS SHELLY BEACH, STOP AT BRIE SPIES MARINE DRIVE AT PICK UP AND DROP OFF ZONE PROCEED WITH MARINE DRIVE, STOP AND PICK UP IN MARINE DRIVE (OLD DRIVE-IN), PROCEED WITH MARINE DRIVE-PICK UP AND DROP OFF AT OLD MCDONALDS FARM, STOP AND DROP OFF AT PORT SHEPSTONE TECHNIKON PROCEED WITH THE R61 - TURN RIGHT AT QUARRY ROAD INTERSECTION, TURN LEFT IN BAZELY ROAD, TURN LEFT IN CONNER STREET, TURN RIGHT IN MCARTHUR STREET, TURN RIGHT IN DENNIS SHEPSTONE, TURN LEFT IN RYDER STREET ACROSS NELSON MANDELA DRIVE INTO PORT SHEPSTONE TAXI RANK SAME ROUTE BACK.

12.10 FROM PORT EDWARD TO PORT SHEPSTONEFROM PORT EDWARD TAXI RANK TURN RIGHT TO THE ROBOT, AT THE ROBOT TURN LEFT TO R61 AND PROCEED WITH R61 TOWARDS MUNSTER PICK UP AND DROP OFF AT MUNSTER, PROCEED TO TRAFALGAR PICK UP AND DROP OFF AND PROCEED TOWARDS SAN LAMEER PICK UP AND DROP OFF MARINA BEACH PROCEED TOWARDS SOUTHBROOM BUS STOP PICK UP AND DROP. PROCEED STRAIGHT WITH R61, TURN LEFT TO ALFORD ROAD AND TURN RIGHT WITH ALFORD TO R620, PROCEED WITH R620 MARINE DRIVE TO MANABA PICK UP AND DROP OFF AT MANABA BUS STOP, PROCEED WITH MARINE DRIVE UVONGO PICK UP AND DROP OFF UVONGO BUS STOP, PROCEED TO ST MICHAELS PICK UP AND DROP OFF, PROCEED WITH MARINE DRIVE TOWARDS MC DONALDS FARM STOP AND DROP OFF, PROCEED WITH MARINE DRIVE TOWARDS MC DONALDS FARM STOP AND DROP OFF PORT SHEPSTONE TECHNIKON PROCEED WITH R61TURN RIGHT AT QUARRY ROAD INTERSECTION TURN LEFT IN BAZLEY ROAD TURN LEFT INTO CORNNER ROAD TURN RIGHT IN MC ARTHUR STREET TURN RIGHT IN DENNIS SHEPSTONE TURN LEFT IN RYDER STREET ACROSS NELSON MANDELA INTO PORT SHEPSTONE TAXI RANK SAME ROUTE BACK TO PORT EDWARD. (CHANGE OF STARTING POINT) AS PER THE DECISION OF THE BOARD.

12.11 MARGATE TO PORT EDWARD

FROM MARGATE TAXI RANK TURN LEFT TO MARINE DRIVE,PICK UP AT VILLA DEL SOL,TURN RIGHT ALFORD AVENUE 61 - TURN LEFT R61 TOLL ROAD,PROCEED WITH TOLL THROUGH SOUTHBHROOM,PICK UP AND DROP OFF SOUTHBROOM,PROCEED ALONG R620 TOWARDS PORT EDWARD,PICK UP AND DROPOFF AT SAN LAMEER,PROCEED ON THE R620 TOWARDS TRAFALGAR,PICK AND DROP OFF AT TRAFALGAR PROCEED ON THE R620 TOWARDS MUNSTER,PICK UP AND DROP OFF AT MUNSTER,PROCEED ON THE R620 PICK UP AND DROP OFF AT IZINGOLWENI TURN OFF,PROCEED R620 TOWARDS PORT EDWARDS SAME ROUTE BACK TO MARGATE.

12.12 2. PORT EDWARD /IZINGOLWENI/BRAEMER/MARGATE ROUTE.

FROM BRAEMAR ROAD, IZINGOLWENI, PORT EDWARD, TURN LEFT INTO BRAEMAR ROAD, PROCEED ALONG BRAEMAR ROAD TOWARDS IZINGOLWENI, TURN RIGHT - GRAVEL ROAD BRAEMAR/ NZIMANDE ROAD, ENKONENI STORE-DROP OFF AND PICK UP, PROCEED ALONG GRAVEL ROAD- ENKOMENI TOWARDS NZIMANDE, PROCEED ALONG PASS ENTABENI SCHOOL, PROCEED SOMBISI STORE, TURN LEFT D861 TO WOZA PROCEED TO BAMBULA TAXI RANK TONGAAT ROAD TOWARDS PORT EDWARD PROCEED PAST TONGASI SCHOOL, TONGASI TAXI RANK,BALUNA ROAD TURN RIGHT TOWARDS PORT EDWARD TAXI RANK SAME ROUTE BACK.



LGKZNG27-2018-OCT

REGION: ALL

12.13 FROM PORT EDWARD TAXI RANK TURN RIGHT INTO MAIN ROAD ROBOTS PROCEED R61 TOLL TOWARDS MARGATE, PROCEED R61 PAST PALM BEACH, TURN LEFT TOWARDS IZINGOLWENI, NZIMAKWE ROAD - TAR ROAD PROCEED TO THE OLD MUNSTER ROAD – MUNSTER SHOPPING CENTRE, TURN RIGHT INTO IZINGOLWENI GRAVEL ROAD PASS JERICO STORE, PICK UP AND DROP OFF AT GATE STORE, TONGASI ROAD D1097,TURN RIGHT D0861 - WOZA ROAD PROCEED STRAIGHT ALONG WOZA ROAD, TURN LEFT TO PORT EDWARD TAXI RANK.

12.14 8. LAMONT ROUTE - MARGATE.

FROM MANKUTSHANE RANK, TURN RIGHT GRAVEL ROAD D1091, STOP MONDE HIGH SCHOOL PROCEED ALONG D1091 GRAVEL ROAD, DLAMINI STOP PICK AND DROP OFF,MTHOMBOTHI SCHOOL STOPPING ZONE PROCEED ALONG TO LUDIMOLA CLINIC – PICK AND DROP OFF ZONE, LAMONG BIG STOP - STOP OFF AND PICK UP - DIP TANK, TURN OFF TO SERVICE ROAD NQMWEMABALA, TURN RIGHT TOWARDS SUNDUZA ROAD PROCEED STRAIGHT WITH DINGSTONE GRAVEL ROAD, TURN AROUND AT SUNDUZA TAXI RANK USE THE SAME ROUTE BACK TO MARGATE TAXI RANK AND RETURN.

12.15 PORT EDWARD TO WOZA / NZIMAKWE ROUTE.

FROM PORT EDWARD TAXI RANK TURN RIGHT INTO MAIN ROAD ROBOT, PROCEED R61 TOLL TOWARDS MARGATE, PROCEED R61 PALM BEACH, TURN LEFT TOWARDS IZINGOLWENI. NZIMAKWE ROAD ---TARR ROAD, PROCEED TO MUNSTER ROAD ?MUNSTER SHOPPING CENTRE, TURN RIGHT INTO IZINGOLWENI GRAVEL ROAD PASS JERICHO STORE PICK UP AND DROP OFF AT GATE STORE, THONGASI ROAD D1097, TURN RIGHT D0861- WOZA ROAD, PROCEED STRAIGHT ALONG WOZA ROADD, TURN LEFT TO PORT EDWARD TAXI RANK.

12.16 FROM PORT EDWARD / XOLO/ GCILIMA ROUTEPORT EDWARD TAXI RANK TOWARDS XOLO ROUTE TRIBAL AREA, PORT EDWARD/ IZINGOLWENI TARR ROAD, TURN RIGHT PENDUKA TOWARDS GCILIMA AND MARGATE TAXI RANK, PROCEED WITH GRAVEL ROAD --- PENDUKA MANZAMHLOPHE GRAVEL ROAD, PROCEED PASS JABULANI STORE D1095 GRAVEL XOLO SERVICE GRAVEL ROAD, PROCEED ALONG TOWARDS GCILIMA, KWA MKHIZE STORE ? DROP OFF AND PICK UP, TURN LEFT TO D1092 NKOTHANENI, TURN AROUND AT NKOTHANENI/THUTHUKA TAXI RANK, TURN RIGHT OKHUSHWINI GRAVEL ROAD, THOKOTHE ROAD SERVICE DELIHLAZO TAXI RANK, TURN AROUND SAME BACK.

12.17 PORT EDWARD TO MARGATE.

FROM PORT EDWARD TAXI RANK TURN RIGHT TO THE ROBOT, AT THE ROBOT TURN LEFT TO R61 AND PROCEED WITH R61 TOWARDS MUNSTER PICK UP AND DROP OFF AT MUNSTER, PROCEED TO TRAFALGAR PICK UP AND DROP OFF AND PROCEED TOWARDS SAN LAMEER PICK UP AND DROP OFF MARINA BEACH PROCEED TOWARDS SOUTHBROOM BUS STOP PICK UP AND DROP OFF, PROCEED STRAIGHT WITH R61, TURN LEFT TO ALFORD ROAD AND TURN RIGHT WITH ALFORD TO R620, PROCEED WITH R620 TO EMOYENI TAXI RANK, SAME ROUTE BACK TO THE RANK.

12.18 STARTING POINT – BREAMER ROAD, IZINGOLWENI, PORT EDWARD TURN LEFT INTO BREAMER ROAD. PROCEED ALONG BREAMER ROAD TOWARDS IZINGOLWENI, TURN RIGHT- GRAVEL ROAD BREAMER /NZIMAKWE ROAD, ENKONENI STORE- DROP OFF AND PICK UP, PROCEED ALONG GRAVEL ROAD – ENKONENI TOWARDS NZIMAKWE, PROCEED ALONG, PASS ENTABENI SCHOOL, PROCEED SOMPISI STORE, TURN LEFT D861 TO WOZA, PROCEED TO BHAMBULA TAXI RANK, THONGASI ROAD TOWARDS PORT EDWARD, PROCEED PASS THONGASI SCHOOL, THONGASI TAXI RANK, BALULA ROAD, TURN RIGHT TOWARDS PORT EDWARD TAXI RANK, SAME ROUTINE BACK.

12.19 .LAMONT ROUTE- MARGATE .

FROM MANKUNTSHANE RANK, TURN RIGHT GRAVEL ROAD D1091, STOP MLONDE HIGH SCHOOL, PROCEED ALONG D1091 GRAVEL ROAD, DLAMINI STOP PICK UP AND DROP OFF, MTHOMBOTHI SCHOOL STOPPING ZONE, PROCEED ALONG TO LUDIMALA CLINIC --- PICK UP AND DROP OFF ZONE, LAMONT BIG STOP? DROP OFF AND PICK UP? DIP TANK, TURN OFF TO SERVICE ROAD NGWEMABALA, TURN TOWARDS SUNDUZA TAXI RANK. USE THE SAME ROUTE BACK TO MARGATE TAXI RANK AND RETURN.

2)

4)



GAZETTE

LGKZNG27-2018-OCT

REGION: ALL

Application Number: APP0104378

3) Applicant: SH NGCOBO ID NO. 8309225670089

Association: INANDA TAXI OWNERS ASSOCIATION

5) Existing Licence Holder: NGCOBO VA

ID NO. 4009145472087

7) Type of application: NORMAL TRANSFER

9) Vehicle Type: MINIBUS 11) Region: GREATER NORTH

Existing Licence Holder Address:

Gazette Number: LGKZNG27-2018-OCT

P O BOX 43762 INANDA 4310

8) **Operating Licence Number:**

LGKZN1403001388

Applicant Address:

P O BOX 43762

KWAZULU NATAL

INANDA

4310

1 X 15 (SEATED) + 0 (STANDING) 10)

12.1 1.5 EMTSHEBHENI TO DURBAN VIA CONGO INANDA: CONGO TO DURBAN

> FROM THE STARTING POINT AT EMSTHEBHENI TAXI RANK ON M25/MR93, ALONG MR93 AROUND THE CIRCLE, TURNING RIGHT INTO M27, ALONG M27, TURNING RIGHT INTO UN-NAMED ROAD AND PROCEED TO CONGO AND RETURN ALONG THE SAME ROUTE TURNING LEFT INTO M27, ALONG M27, TURN LEFT INTO MR93, ALONG MR93, INTO KWAMASHU HIGHWAY (M25), INTO NORTH COAST ROAD (R12), INTO UMGENI ROAD,-(INTO SOLDIER'S WAY AND PROCEED TO SOLDIER'S WAY TAXI RANK), OR (RIGHT INTO LEOPOLD STREET, RIGHT INTO WARWICK AVENUE, INTO CENTENARY ROAD, AND PROCEED TO CENTENARY ROAD TAXI RANK).

AI TERNATIVEI Y

UMGENI ROAD,-(LEFT INTO ARGYLE ROAD, RIGHT INTO BRICKHILL ROAD, INTO POINT ROAD, RIGHT INTO BAY TERRÀCE, RIGHT INTO STANGER STREET, LEFT INTO ORDNANCE ROAD, LEFT INTO SOLDIER'S WAY, RIGHT INTO QUEEN STREET, RIGHT INTO FIELD STREET AND PROCEED TO SOLDIER'S WAY TAXI RANK).SOLDIER'S WAY, RIGHT INTO QUEEN STREET, INTO RUSSEL STREET, LEFT INTO LEOPOLD STREET, RIGHT INTO WARWICK AVENUE, INTO CENTENARY ROAD AND PROCEED TO CENTENARY ROAD TAXI RANK. SOLDIER'S WAY, RIGHT INTO PINE STREET, INTO RUSSEL STREET, LEFT INTO LEOPOLD SREET, RIGHT INTO WARWICK AVENUE, INTO CENTENARY ROAD AND PROCEED TO CENTENARY ROAD TAXI RANK. RIGHT INTO LEOPOLD STREET, RIGHT INTO WARWICK AVENUE, RIGHT INTO ALICE STREET, RIGHT INTO SOLDIER'S WAY AND PROCEED TO SOLDIER'S WAY TAXI RANK

12.2 EMTSHEBHENI TO DURBAN VIA NAMIBIA (INANDA):

NAMIBIA TO DURBAN

FROM THE STARTING POINT AT EMTSHEBHENI TAXI RANK ON M25/MR93, ALONG MR93 AROUND THE CIRCLE, PROCEED STRAIGHT PASSING INANDA POLICE STATION, ALONG NEWLANDS EXPRESS WAY, TURNING INTO F16 TREE ROAD, ALONG F16 TREE ROAD, TURNING LEFT INTO AN UN-NAMED ROAD TO NAMIBIA, CONTINUE ALONG AN UN-NAMED ROAD, TURN RIGHT INTO F16 TREE ROAD, RIGHT INTO NEWLANDS EXPRESS WAY, ALONG NEWLANDS EXPRESS WAY, INTO MR93, ALONG MR93, INTO KWAMASHU HIGHWAY (M25), ALONG M25, TURN RIGHT INTO N2, ALONG N2, LEFT INTO M21 OFF-RAMP, CONTINUE ALONG THE OFF-RAMP TO THE INTERSECTION WITH M19 (UMGENI ROAD), LEFT INTO M19, INTO UMGENI ROAD (R102), ALONG UMGENI ROAD AND CONTINUE AS PER (1.4) OR (1.5) ABOVE

- 12.3 INANDA GLEBE/ NAMIBIA/ MASTEBHINI/ NONHLANHLA'S PLACE FROM EMTSHEBHENI TAXI RANK ON M25/MR93, ALONG THE M25, PASSING THE TRAFFIC CIRCLE, INTO NEWLANDS EXPRESS WAY (P138), PASSING INANDA POLICE STATION-(INTO EMASTEBHISINI OR TURN LEFT INTO BHEKUZULU DRIVE, ALONG BHEKUZULU DRIVE, TURN LEFT INTO A ROAD LEADING TO NAMIBIA AND RETURN TURNING TO BHEKUZULU DRIVE OR TURNING LEFT INTO ITHENDE DRIVE PASSING THE FIRST LEFT, TURNING LEFT JUST BEFORE ETHEMBENI BUTCHERY, ALONG THIS ROAD UNTIL THE T-JUNCTION WITH BHEKUZULU DRIVE, TURN LEFT INTO BHEKUZULU DRIVE, RIGHT INTO P138 AND PROCEED TO TAXI RANK IN EMTSHEBHENI ON M25/MR93.
- EMTSHEBHENI TO UMHLANGA ROCKS :FROM EMTSHEBHENI TAXI RANK ON M25/MR93, ALONG MR93, 12.4 INTO KWAMASHU HIGHWAY (M25), ALONG THE M25, LEFT INTO THE N2, ALONG THE N2, LEFT INTO AN OFF-RAMP TO THE M41, RIGHT INTO THE M41, ALONG THE M41, LEFT INTO AN OFF-RAMP TO UMHLANGA ROCKS DRIVE, LEFT INTO UMHLANGA ROCKS DRIVE, INTO LIGHTHOUSE ROAD, LEFT INTO TANAGER WAY TO AN APPROVED TAXI RANK ON TANAGER WAY.



LGKZNG27-2018-OCT

REGION: ALL

12.5 FROM ANY OF THE ABOVE ROUTES IN 1 TO DURBAN: VIA SPHAGHETTI JUNCTION.
INTO MR93, ALONG MR93, INTO KWAMASHU HIGHWAY (M25), ALONG M25 TURN RIGHT INTO THE N2,
ALONG THE N2, LEFT INTO THE N3 ON RAMP, ALONG THE N3, INTO OLD DUTCH ROAD? (LEFT INTO
CENTENARY ROAD AND PROCEED TO CENTENARY ROAD TAXI RANK) OR (INTO ALICE STREET, RIGHT
INTO SOLDIERS WAY AND PROCEED TO SOLDIERS WAY TAXI RANK AND RETURN AS FOLLOWS:
RETURN ROUTES:

4.1. FROM CENTENARY ROAD TAXI RANK RETURN TO WESTERN FREEWAY, M3 AND RETURN TO STARTING POINT ALONG THE SAME ROUTE IN REVERSE.

4.2. FROM SOLDIERS WAY TAXI RANK INTO PINE STREET AND PROCEED TO THE WESTERN FREEWAY (N3) AND RETURN TO THE STARTING POINT AS IN 4.1

5. FROM ANY OF THE ABOVE STARTING POINTS TO DURBAN: VIA NORTH COAST ROAD: INTO MR93, ALONG THE MR93, INTO KWAMASHU HIGHWAY (M25), ALONG M25, INTO NORTH COAST ROAD, INTO UMGENI ROAD AND CONTINUE AS PER(1.4) OR (1.5) ABOVE.

12.6 FROM EMTSHEBHENI TAXI RANK ON M25/MR93, ALONG MR93, INTO KWAMASHU HIGHWAY (M25), ALONG THE M25, LEFT INTO THE N2, ALONG THE N2, LEFT INTO AN OFF-RAMP TO THE M41, RIGHT INTO THE M41, ALONG THE M41, LEFT INTO AN OFF-RAMP TO UMHLANGA ROCKS DRIVE, LEFT INTO UMHLANGA ROCKS DRIVE, INTO LIGHTHOUSE ROAD, LEFT INTO TANAGER WAY TO THE APPROVED TAXI RANK IN TANAGER WAY.

RETURN ROUTE:

UMHLANGA ROCKS TO EMTSHEBHENI

FROM AN APPROVED TAXI RANK IN TANAGER WAY, ALONG TANAGER WAY, RIGHT INTO LAGOON DRIVE, RIGHT INTO LIGHTHOUSE ROAD, INTO UMHLANGA ROCKS DRIVE,

ALTERNATE 1

RIGHT INTO THE ON-RAMP TO THE M41, ALONG THE M41, LEFT INTO THE N2, ALONG THE N2, LEFT INTO THE OFF-RAMP TO KWAMASHU HIGHWAY (M25), RIGHT INTO KWAMASHU HIGHWAY, ALONG M25, INTO MR93, AND PROCEED TO EMTSHEBHENI TAXI RANK ON M25/MR93.

ALTERNATE 2

UMHLANGA ROCKS DRIVE, RIGHT INTO BLACKBURN ROAD, RIGHT INTO NORTH COAST ROAD, INTO KWAMASHU HIGHWAY (M25), ALONG THE M25, INTO MR93 AND PROCEED TO EMTSHEBHENI TAXI RANK ON M25/MR93.

RESTRICTION

NO SETTING DOWN OF PASSENGERS ON UMHLANGA ROCKS DRIVE AND BLACKBURN ROAD ON RETURN LEG, PASSENGERS TO BE DROPPED OFF ONLY ON FORWARD LEG.

- PUTCO DEPORT TO DURBAN VIA MSHAYAZAFE: FROM EMTSHEBHENI TAXI RANK ON M25/MR93, ALONG M25, TURN RIGHT INTO KWAMSHAYAZAFE (OLD CASSIM STORE), PROCEED ALONG THAT ROAD, TURNING RIGHT BEFORE DEPART, PROCEED ALONG THE NARROW ROAD AND RETURN TURNING RIGHT INTO M25 AND PROCEED AS IN (1.4) OR (1.5) ABOVE.
- PUTCO DEPORT/SPORTS GROUND/SAWOTIFROM: EMTSHEBHENI TAXI RANK ON M25/MR93, ALONG M25, PASSING SHEMBE MEMEORIAL/KWAMAWULA, TURN LEFT INTO A ROAD OPPOSITE THE ROAD LEADING TO THE OLD PUTCO DEPORT, ALONG THIS ROAD TURNING LEFT JUST AFTER THE SPORTS GROUND, CONTINEU PASSING KWASAWOTI, AT THE T-JUNCTION TURN RIGHT PROCEEDING UNTIL THE T-JUNCTION WHICH BECOMES WESTHAM DRIVE, TURN RIGHT PASSING THE SPORTS GROUND, TURN LEFT INTO M25.
- 12.9 FROM EMTSHEBHENI TAXI RANK ON MR25/MR93, ALONG MR93, AROUND THE CIRCLE, PROCEED TURNING RIGHT INTO M27, AND PROCEED TO AMATIKWE(SS), AND RETURN ALONG M27, TURN LEFT INTO MR93, ALONG MR93, INTO KWAMASHU HIGHWAY(M25), ALONG M25, RIGHT INTO N2, ALONG N2, LEFT INTO INANDA ROAD (M21) OFF-RAMP, LEFT INT INTO INANDA ROAD, ALONG INANDA ROAD, INTO SEA COW LAKE ROAD, RIGHT INTO NORTH COAST ROAD, INTO UMGENI ROAD.
- 12.10 NYONI THWELENYE TO DURBAN

FROM EMTSHEBHENI TAXI RANK ON MR25/MR93, AROUND THE CIRCLE, TURNING RIGHT INTO M27, ALONG M27, PASSING HLOLOHOLO AND PROCEED ALONG ALONG ROAD TO NYONI THWELENYE, AND RETURN TO M27, ALONG M27, LEFT INTO MR93, ALONG MR93, INTO MR936, INTO KWAMASHU HIGHWAY(M25), ALONG M25, RIGHT INTO THE N2, LEFT INTO INANDA ROAD(M21) OFF-RAMP, LEFT INTO INANDA ROAD, ALONG INANDA ROAD, INTO SEA COW LAKE ROAD, RIGHT INTO NORTH COAST ROAD, INTO UMGENI ROAD AND CONTINUE AS PER (1.4) OR (1.5) BELOW.



LGKZNG27-2018-OCT

REGION: ALL

12.11 EMSTHEBHENI TO DURBAN VIA EMACHOBENI (INANDA) / GWALA'S HOUSE

FROM THE STARTING POINT AT EMSTHABHENI TAXI RANK ON M25/MR93, ALONG MR93,AROUND THE CIRCLE, PROCEED STRAIGHT PASSING INANDA POLICE STATION, ALONG NEWLANDS EXPRESS WAY (D138), ALONG NEWLANDS EXPRESS WAY, TURNING LEFT INTO DALMENY ROAD, CONTINUE PASSING (ETHEMBENI) STORE TO EMEPHENI.

RETURN.

ALONG DALMENNY ROAD, TURNING LEFT INTO NEWLANDS EXPRESS WAY, PROCEED ALONG NEWLANDS EXPRESS WAY TO GWALA'S HOUSE AND RETURN ALONG NEWLANDS EXPRESS WAY, INTO MR93, ALONG MR93, INTO KWAMASHU HIGHWAY (M25), ALONG M25, RIGHT INTO N2, ALONG N2,LEFT INTO M25 OFF-RAMP, (LEFT INTO M21 (INANDA ROAD), ALONG M21, INTO SEA COW LAKE ROAD, RIGHT INTO NORTH COAST ROAD, RIGHT INTO NORTH COAST ROAD OR PROCEED ALONG THE OFF-RAMP, TURN LEFT INTO M19 (UMGENI ROAD) INTO UMGENI ROAD (R102), ALONG UMGENI ROAD, AND CONTINUE AS PER (1.4) OR (1.5).

12.12 NGONGCWENI TO DURBAN

FROM THE TAXI RANK AT EMSTHEBHENI ON M25/MR93, ALONG MR93 PASSING THE TRAFFIC CIRCLE INTO NEWLANDA EXPRESS WAY (P138), ALONG P138, TURING RIGHT AFTER PASSING EMASTEBHENI, CONTINUE ALONG THE ROADP138, TURNING RIGHT AFTER PASSING EMASTEBHISINI, CONTINUE ALONG THE ROAD TURNING RIGHT INTO OLD MACHOBENI ROAD, ALONG OLD MACHOBENI ROAD, TURN LEFT NEAR THE OLD POST OFFICE BUILDING AND CONTINUE PASSING ZIMELENI STORE CONTINUE PASSING VUSUKUKHANYA PRIMARY SCHOOL. AT THE T-JUNCTION WITH M27 AND PROCEED UNTIL THE T-JUNCTION WITH M27 AND PROCEED TO EMTSHEBHENI TAXI RANK ON M25/MR93.

12.13 | RETURN ROUTES: DURBAN TO INANDA (EMTSHEBHENI TAXI RANK)

3.1. FROM SOLDIERS WAY TAXI RANK, RIGHT INTO FIELD STREET, INTO ALBERT STREET, INTO UMGENI ROAD (R102) INTO NORTH COAST ROAD, INTO KWAMASHU HIGHWAY (M25), INTO MR93 AND PROCEED TO EMTSHEBHENI TAXI RANK AND TO ANY OF THE STARTING POINTS MENTIONED IN THE FORWARD JOURNEY.

OR

3.2. RIGHT INTO FIELD STREET, LEFT INTO LEOPOLD STREET, INTO CANNONGATE ROAD INTO THE N3, ALONG THE N3 (WEST BOUND), INTO THE N2, ALONG THE N2, LEFT INTO KWAMASHU HIGHWAY (M25), ALONG THE M25AND PROCEED AS IN (1.4.) ABOVE IN REVERSE TO THE STARTING POINT.

12.14 FROM CENTENARY ROAD TAXI RANK.

RIGHT INTO MARKET ROAD, LEFT INTO ALICE STREET, LEFT INTO ALBERT STREET INTO UMGENI ROAD, INTO NORTH COAST ROAD, INTO KWAMASHU HIGHWAY (M25) INTO M93, PROCEED TO EMTSHEBHENI TAXI RANK AND TO ANY OF THE STARTING POINTS MENTIONED ON THE FORWARD JOURNEY IN REVERSE.

OR

RIGHT INTO MARKET ROAD, ALONG MARKET ROAD, RIGHT INTO LEOPOLD STREET, INTO CANONGATE ROAD, INTO THE N3 ALONG THE N3 (WEST BOUND), INTO THE N2 ALONG THE N2, LEFT INTO KWAMASHU HIGHWAY (M25), ALONG THE M25 AND PROCEED A IN (1.5) ABOVE IN REVERSE TO THE STARTING.

12.15 FROM ANY OF THE ABOVE STARTING POINTS TO DURBAN: VIA NORTH COAST ROAD: INTO MR93, ALONG THE MR93, INTO KWAMASUH HIGHWAY (M25) ALONG M25, INTO NORTH COAST ROAD, INTO UMGENI ROAD AND CONTINUE AS PER (1.4)OR(1.5).



LGKZNG27-2018-OCT

REGION: ALL

12.16 1. MTSEBHENI TO DURBAN VIA EKUKHANYENI.

1.1 EKUKHANYENI TO DURBAN

FROM EMTSHEBHENI TAXI RANK(DESPATCHING POINT)ONM25/MR93, ALONG MR93, AROUND THA CIRCLE, PROCEED AND TURNING RIGHT INTO M27, ALONG M27 AND PROCEED INTO EKUKHANYENI, RETURN ALONG M27, TURNING LEFT INTO MR93, ALONG MR93, INTO KWAMASHU HIGHWAY(M25), ALONG M25, RIGHT INTO N2, ALONG THE N2, TURNING LEFT AT THE OFF-RAMP TO M21(INANDA ROAD), LEFT INTO INANDA ROAD, INTO SEA COW LAKE ROAD, RIGHT INTO NORTH COAST ROAD, INTO UMGENI ROAD AND CONTINUE AS PER(1.4) OR (1.5)BELOW, PICKING UP AND DROPPING OFF EN IROUTE

12.17 1.4 MTSHEBHENI TO DURBAN VIA NGOQOKAZI.

NGOQOKAZI TO DURBAN.

FROM THE STARTING POINT AT EMTSHEBHENI TAXI RANK ON MR25/MR93,ALONG MR93 AROUND THE CIRCLE, TURNING RIGHT INTO M27, ALONG M27, LEFT INTO MR93/M25, ALONG M25, INTO KWA-MASHU HIGHWAY(M25), TURN RIGHT INTO N2, ALONG THE N2, TURN LEFT INTO THE M21 (INANDA ROAD)OFF-RAMP, LEFT INTO M21, INTO SEA COW LAKE ROAD, RIGHT INTO NORTH COAST ROAD, INTO SOLDIER'S WAY AND PROCEED TO SOLDIER'S WAY TAXI RANK, OR RIGHT INTO LEOPOLD STREET, RIGHT INTO WARWICK AVENUE, INTO CENTENARY ROAD AND PROCEED TO CENTENARY ROAD TAXI RANK.



LGKZNG27-2018-OCT

REGION: ALL

) Application Number: APP0104418

3) Applicant: KHANYILE VS ID NO. 6805210537086

Association: NQUTHU DISTRICT PIONEERS TAXI

ASSOC

5) Existing Licence Holder: NOT APPLICABLE

ID NO. NOT APPLICABLE

2) Gazette Number: LGKZNG27-2018-OCT

4) Applicant Address: P O BOX 436 NQUTHU 3135

6) Existing Licence Holder Address:

Operating Licence Number: LKNKZN0126185

NOT APPLICABLE

7) Type of application: NEW OPERATING LICENCE

10) 1 X 15 (SEATED) + 0 (STANDING)

11) Region: UMZINYATHI

Vehicle Type: MINIBUS

12.1 ROUTE 1.

FROM NQUTHU TO JOHHANNESBURG

FROM NOUTHU TAXI RANK R66 PROCEED TO MNYANDU CROSSING TURN LEFT TO R33/R68 BYPASS DUNDEE ALONG VICTORIA STREET, INTO KAREL LANDMAN, JOINING R68, RIGHT INTO AND LONG N11, BY PASS NEWCASTLE AND PROCEEDING THROUGH VOLKRUST ALONG JOUBERT STREET INTO DAN PIENAAR STREET (R543) INTO AND ALONG r23 TO \$TANDERTON, PASSING THROUGH STANDERTON, ALONG BOTHA STREET, LOMBARD STREET, KROG STREET INTO R23 BY PASSING GREYLINGSTAD AND BALFOUR TOWARDS HEIDELBERG, TURN RIGHT INTO N3, PROCEED DIRECT TO VOSLOORUS TAXI RANK AND PROCEED INTO AND ALONG N17 TO GERMISTON TAXI RANK, OFF LOADING ONLY AND PROCEED DIRECT TO M2 INTO AND ALONG N12, PEASE ROAD TO BARA CITY TAXI RANK AND RETURN TO NQUTHU ALONG THE FORWARD ROUTE IN REVERSE.

8)

12.2 ROUTE 2.

ALTERNATIVE ROUTE

From Nquthu Taxi Rank into R34 to Bloodriver, bypassing Utrecht, right into N11 and Proceed as in Route 1 above

12.3 ROUTE 3

FROM NQUTHU TO DURBAN

From Nquthu Taxi Rank into and along R68 to Babanango,right into R34,passing through Melmoth,right into R66 passing through Eshowe,proceedalong R66,right into R102 to Ngingindlovu and proceed to stanger along R102,passing through Stanger and to N2,right into R1020/N2 and proceed direct to Durban into R102 into Umngeni Road (R102) setting down at Durban Station and proceed along Umngeni Road into Soldiers Way,right into Leopold Street,left into Market Street,right into Smith Street,right into warwick Avenue,into University Avenue Taxi Rank and return along Warwick Avenue,right into Alice Street,left into Albert Street,right into Umngeni Road and return to Nquthu along the forward route in reverse.

12.4 ROUTE 4

FROM NQUTHU TO EMPANGENI

From Nquthu Taxi Rank along the same route as in 3above,up to Nkwalini along R66 at Kwalini turn left into and along R34,which becomes Main Road and procced direct to Empangeni Taxi Rank and return the forward route in reverse.

12.5 ROUTE 29

FROM NQUTHU TO DUNDEE

From Nquthu Taxi Rank,into P36/2 into R68,left into R33 into Victoria Street,right into Smith Street into Dundee Taxi rank and return to Nquthu along the forward route in reverse.

CONDITIONS/RESTRICTIONS

- 1.The picking up and setting down of passengers on this route must be conducted strictly and in accondance with agreement between Nquthu Taxi Association and Dundee Taxi Association dated 2006.01.03.
- The route may only be allocated to those members and vehicle for which specifically application have been made and approved by the Board.



LGKZNG27-2018-OCT

REGION: ALL

12.6 ROUTE 9 FROM NQUTHU TO NONDWENI

From Nquthu Taxi rank to Nondweni Taxi Rank along Main Road (P36-2 and return along the forward route in reverse. (picking up and setting down passengers en route.

12.7 ROUTE 27

FROM NONDWENI TO VRYHEID

From Nondweni into along P63-2,left into R48(P59-4) and proceed to Mondlo - Vryheid Road Crossing which is R17, turn left into R34 and proceed into and along East Street,left into Church Street and turn left into Vryheid Taxi Rank and return along forward route in reserve.

12.8 ROUTE 30

FROM NQUTHU TO ULUNDI

From Nquthu Taxi Rank to Ulundi Taxi Rank proceed along R68 to Babanango along R68,turn left to Gravel Road P432 down to a T-Junction from Vryheid to Melmoth (R34) right into and R34,left into and along R66 into Ulundi Taxi Rank and return with some passengers along the forward route in reserve.

12.9 ROUTE 31.

FROM NQUTHU TO LADYSMITH

From Nquthu Taxi Rank,into and along P36/1 (R68),left into R33 to Dundee,passing through Dundee along Victoria Street,into Karel Landman Street,joining R68 and proceed along R68,bypassing Glencoe.left into along N11-2 to Ladysmith.At the first Robot,turn left into Illing Road,and proceeds to Illing Road Taxi Rank and return along the forwards route in reverse. CONDITIONS/RESTRICTIONS

No picking up setting down of passengers enroute between Nquthu and Ladysmith.

12.10 ROUTE 32

FROM NQUTHU TO PIETERMARITZBURG

From Nquthu Taxi Rank proceed as per route 31 to Ladysmith. Upon entering lad to Pietermaritzburg via Dundee via which becomes R33/R68 via Glencoe R1ysmith turn left at the first traffic light into and along R44 into P325 becoming P544,into R103 bypassing Colenso into N3 and proceed direct to Pietermaritzburg. Entering Pietermaritzburg left into the church street offramp, right into Church Street and proceed into the approved Taxi rank off Church Street and return along the forward route in reverse.

12.11 ROUTE 28

FROM NQUTHU TO QHUDENI

From Nquthu Taxi Rank into and along R68 and and turn right into P16/3 to P32 KwaBaloyi Qhudeni and return to Nquthu with along the foward route in reverse.

12.12 ROUTE 16

FROM SIBONGILE L1993 SUB RANK TO R68

From Sibongile along L1993 into R68 and proceed into Nquthu Taxi rank and return.

12.13 ROUTE 17

FROM MABULULWANE TO NQUTHU

From Mabululwane Sub Taxi Rank into and along D1297 into R68 and proceed to Nquthu Taxi rank and return.

12.14 ROUTE 5.

FROM NQUTU TO NEWCASLE

From Nquthu Taxi rank into and along into and along P54 to blood River,into R34(p41),into R37,left into N11 and proceed to Newcastle,into Allen Street at the last robot turn left and right to Newcastle Taxi rank return to Nquthu along the forward route in reverse.



LGKZNG27-2018-OCT

REGION: ALL

| | REGION: ALL |
|-------|---|
| 12.15 | ROUTE 6. FROM NQUTHU TO EMONDLO |
| | From Nquthu to Emondlo Taxi rank along P54,turn off at Masondo Crossing which becomes R9 picking up and dropping off en route and return along the forward route in reverse. |
| 12.16 | ROUTE 7. FROM NQUTHU TO VRYHEID |
| | From Nquthu into and along P54,turn off at Masondo Crossing which becomes R9,proceed along Mondlo/Gobinsimbi which becomes r14 and proceed to juction of Vryheid and Melmoth Roads which becomes R43 and proceed to Utrecht Street in Vryheid.at the first robot,turn right and short left Vryheid Taxi Rank and return along the forward route in reverse. |
| | RESTRICTIONS: RESTRICTED FROM PICKING UP OR SETTING DOWN AT MONDLO EITHER WAY. |
| 12.17 | ROUTE 10 FROM ZICOLE TO NQUTHU |
| | From KwaMbatha Trading Store into and along D1347,right into P54 and proceed to Nquthu Taxi rank and return along the forward route in reverse. |
| 12.18 | ROUTE 11 FROM St.AUGUSTINE'S TO NQUTHU |
| | From Augustine's School into and along D1361,right into R68 and proceed to Nquthu Taxi Rank and return along the forward route in reserve. |
| 12.19 | ROUTE 12 FROM SILUTSHANA TO NQUTHU |
| | From Silutshana Sub rank into and along R68 to Nquthu Taxi rank and return along the forward route in reserve |
| 12.20 | ROUTE 13 FROM HLATHI DAM TO NQUTHU |
| | From Hlathi Dam Sub Rank into and along R68 to Nquthu Taxi rank and return along the forward route in reserve. |
| 12.21 | ROUTE 14 FROM ISANDLWANA TO NQUTHU |
| | From Isandlwana Sub Rank into and along P58,turn left into R68 and proceed to Nquthu Taxi rank and return along the forward route in reverse. |
| 12.22 | ROUTE 8. FROM NQUTHU TO NKANDLA From Nquthu Taxi Rank into and along R68 to Fortlouis,into and along P50-3 straight to Nkandla Taxi Rank and return along the forward route in reverse. |
| 12.23 | ROUTE 15 FROM NCEPHENI TO NQUTHU |
| | From Ncepheni Sub Taxi rank into and along P58,turn into R68 and proceed to Nquthu Taxi rank and return along the forward route in reserve. |
| 12.24 | ROUTE 17 FROM MABULULWANE TO NQUTHU From Mabululwane Sub Taxi Rank into and along D1297 into R68 and proceed to Nquthu Taxi Rank and return. |
| | · |



GAZETTE LGKZNG27-2018-OCT

REGION: ALL

| | 11-41-41111-1- | |
|-------|---|--|
| 12.25 | ROUTE 18. From Hlazakazi to Nquthu From Hlazakazi Sub Taxi Rank into and along D1362, into R68 and proceed to Nquthu Taxi Rank and return. | |
| 12.26 | ROUTE 19. From Mbokodweni to Nquthu From Mbokodwe to Nquthu into and along L1992, into R68 proceed to Nquthu Taxi Rank and return. | |
| 12.27 | ROUTE 20. From Grace Sub Rank into and along P53 to Nquthu Taxi Rank and return. | |
| 12.28 | ROUTE 21. From Grace Sub Rank to Nzimande Mine, into and along P54, into R34, right into P251 and proceed to Nzimande Mine and return. | |
| 12.29 | ROUTE 21. From Grace Sub Rank to Nzimande Mine, into and along P54, into R34, right into P251 and proceed to Nzimande Mine and return. | |
| 12.30 | ROUTE 22. From Grace Sub Rank to Mondlo along P411 and return. | |
| 12.31 | ROUTE 23. From Grace Sub Rank to Dundee, into and along P54, left into and along P34-2, into P33 into Victoria Street, right into Smith Street, into the Dundee Taxi Rank and return. | |
| 12.32 | ROUTE 24. From Grace Sub Rank to Vryheid, into and along P54, right into and along P34-2, into Kerk –Church Street, to the Vryheid Taxi Rank and return, | |
| 12.33 | ROUTE 25. From Grace Sub Rank to Kingsley, into and along P54 to Bloodriver, left into P34-2, into P33, left into Kingsley, into an approved Taxi Rank and return. | |
| 12.34 | ROUTE 26. From Grace Sub Taxi Rank to Utrecht, into and along P54, into R34 (P41), and proceed to Utrecht, left into Utrecht Taxi Rank and return. | |



GAZETTE LGKZNG27-2018-OCT REGION: ALL

12.35 ROUTE 00 CONDITIONS/RESTRICTIONS

- 1. Passengers may be picked up and / or set down only designated Taxi Ranks or Taxi Stops, which shall exclude Bus Stops.
- 2. On the inbound trip to Durban, Pietermaritzburg, Empangeni, Newcastle, Vryheid, Dundee, Ladysmith, and Johannesburg no passengers may be picked up enroute from leaving the magisterial of Nquthu until reaching the destination rank.
- 3. On the return trip to Nguthu, no passengers may be set down until reaching the Magisterial District of Nguthu.
- 4. Entry or ranking on private property is not permitted without the written permission of the landlord, a copy of which must be supplied to the Board before uplifting the operating licence
- 5. Without having entered into an agreement with the other operators on a common route, as contemplated by Section 88 (2) (b) of Act 22 of 2000, picking up or setting down of passengers on such route is not permitted. A copy of such agreement must be supplied to the Board.
- 6. At ranks, whether on-street or off-street, only the taxis that can be accommodated in the demarcated area may occupy the rank, excess vehicles must hold elsewhere at designated holding arrears.
- 7. Rank permits or letters of authority must be produced when uplifting, in respect of all ranks in Municipal arrears, in particular major towns and cities and in particular in respect of inter-provincial destinations.
- 8. The vehicle must be covered by motor vehicle insurance as well as personal liability insurance.
- 9. The allocation of any route or portion of he route is subject to the condition that has been approved and allocated in good faith and such route will be invalid should it transpire that the route or portion thereof will, or has caused conflict due to it having been approved based on incorrect or false information supplied to the Board, or as a result of an error. In such instance the operating licence must be returned to the Board for correction.

MUNICIPAL NOTICES • MUNISIPALE KENNISGEWINGS

MUNICIPAL NOTICE 113 OF 2018

CITY OF UMHLATHUZE: BY-LAWS RELATING TO THE BUILDING AESTHETICS IN THE MUNICIPAL AREA

To provide a regulatory framework for the design of buildings within the City of uMhlathuze municipal jurisdiction.

To promote aesthetically appealing design and construction of buildings within the Municipality's jurisdiction.

To ensure new developments contribute positively to the City's land scape and to encourage individual creativity in the design of buildings.

To ensure sustainable development of the built environment and mitigate the effects of climate change by promoting energy efficient design practices.

To set out the purpose and scope of the bylaw, its application procedures, and effect of decision.

To set out the scope of the bylaw procedures, legal requirements and general matters.

PREAMBLE

WHEREAS Section 156(1) of the Constitution of the Republic of South Africa,1996 (Act No. 108 of 1996) confers on municipalities the right to administer local government matters listed in Part B of Schedule 4 and 5;

WHEREAS Section 156(2) of the Constitution empowers municipalities to make and administer Bylaw for the effective administration of the matters which it has the right to administer;

WHEREAS Section 12(3)(b) of the Municipal Systems Act (Act No. 32 of 2000) grants municipalities the right to adopt Bylaws.

WHEREAS The Architectural Profession Act, 2000 enables registered professionals to design and submit building plans to Council for consideration.

WHEREAS Section 42(1) uMhlathuze Spatial Planning and Land Use Management Bylaw, 2017 empowers municipal planning approval authority to incorporate recommendations by the Municipality's Aesthetics Committee.

WHEREAS Section 7 of the National Building Regulations and Building Standards Act (Act No. 103 of 1977) empowers Council to control the design and construction of buildings.

WHEREAS the control of the design and construction of building falls within the ambit of the powers vested in the Municipality.

ARRANGEMENT OF SECTIONS

- 1 Definitions
- 2 Purpose of Bylaw
- 3 Application of Bylaw
- 4 Establishment and Scope of the Aesthetic Committee
- 5 Quorum
- 6 Decision
- 7 Scope of Bylaw
- 8 Application for approval
- 9 Design Guidelines
- 10 Appeals
- 11 Discretionary Powers
- 12 Interpretation of Bylaw
- 13 Short title and Commencement

1. DEFINITIONS

In this by-law, unless the context otherwise indicates -

- "Accounting officer" means the Municipal Manager (MM) appointed by the Council in terms of Section 56 of the Municipal Systems Act.
- "Advertising" means the act or process of notifying, warning, informing, making known or any other act of transferring information in a visible manner;
- "Architectural Profession Act" means the Architectural Profession Act, 2000 (Act No. 44 of 2000) as amended and any succeeding legislation, and includes any regulations made in terms of the Act.
- "Aesthetics Committee" means the committee appointed by the Accounting Officer.
- "Awnings" means elements added to the face of a building made of semi-permanent materials such as canvas or similar lightweight material along with metal support framework.
- "Balcony" means a platform projecting from a wall, enclosed by a railing, balustrade or similar structure, supported by columns or cantilevered out and accessible from an upper-floor door or window.

- **"Building"** Is any structure or building or part thereof, or any addition or alteration to an existing structure or building, either temporary or permanent in nature and either above or below ground which is of an immovable nature and for whatever purpose used, including any tank, reservoir, swimming pool, tower, mast, wind turbine, bridge, chimney, summerhouse, hothouse, etc. and any wall, retaining wall or close-boarded fence more than two metres in height at any point, but excluding any open fence, post, steps, pier, ramp, fountain, statue, fish-pond, pergola or other garden ornamentation.
- "Canopy" means a structure in the nature of a roof projecting from the facade of a building and cantilevered from that building or anchored otherwise by columns or posts;
- "Clear height" means the vertical distance between the lowest edge of a building and the level of the ground, footway or roadway immediately below such building.
- "Cornice" means ornamental moulding, entablature, frieze, or other roofline treatments.
- "Elevations" are side views of a building, named for the direction from which the building is viewed namely, south elevation, east elevation, north elevation and west elevation.
- "Façade" means the principal front or fronts of a building.
- "Height" means the vertical distance between the ground level and the uppermost edge of a building.
- "Heritage building" means any building or structure older than 60 years or any building or structure formally protected in any other way in terms of the Natural Heritage Resource Act (No 25 of 1999).
- "Main roof-line of a building" means the gutter-line or wall plate level of any roof of a building other than the roof of a veranda or balcony.
- "Municipality" means the City of uMhlathuze KZN282 established in terms of Section 12 of the Municipal Structures Act, 117 of 1998, and includes any political structure, political office bearer, or duly authorised agent thereof or any employee thereof acting in connection with this bylaw by virtue of a power vested in the municipality and delegated or subdelegated to such political structure, political office bearer, agent or employee.
- "National Building Regulations" means the regulations promulgated from time to time under the National Building Regulations and Building Standards Act, 1977 (Act No. 103 of 1977), as amended, herein referred to as NBR.
- "Outdoor Advertising" means the act or process of notifying, warning, informing, making known or any other act of transferring information in a visible manner and which takes place out of doors.
- "Overhang" means structure supported from buildings to provide weather protection for building entry and pedestrian walkways and roofs which extend over the vertical wall of a building.

"Parapet wall" means a low wall which protrudes above the roof or balcony.

"Person" means a natural or legal person.

"Roof" is part of a building envelope, covering on the uppermost part of a building or shelter which provides protection from all-weather elements

"Street Furniture" means public facilities and structures which are not intended primarily for advertising but which are provided for pedestrians and commuters and may include seating benches, planters, pavement litter-bins, bus shelters, pavement clocks and drinking fountains.

"Veranda" means a structure in the nature of a roof attached to or projecting from the facade of a building and supported along its free edge by columns or posts.

2. PURPOSE OF THE BYLAW

This Bylaw seeks to improve the aesthetic appeal of the built environment and the maintenance of the aesthetic quality in all areas which fall under the jurisdiction of the City of uMhlathuze. It is intended to achieve this aim by establishing a balance between:

- a. The need to promote energy efficient and structurally sound buildings without compromising the aesthetics and functionality;
- b. The need for opportunities to communicate between Council and developers;
- c. To ensure continued development growth and upkeep of property value;
- d. The need to contribute to the promotion of tourism and heritage resources; and
- e. The need to protect the public safety and welfare.

3. APPLICATION OF THE BYLAW

This Bylaw applies to all areas which fall under the jurisdiction of the City of uMhlathuze and is binding on all persons to the extent applicable.

4. ESTABLISHMENT AND ROLE OF THE AESTHETICS COMMITTEE

The Accounting Officer resolved to establish the Municipal Aesthetic Committee that will advise Council on aesthetics standards to be adopted for the City of uMhlathuze developments. The Committee is also the reference Task Team for such matters for all development applications, including Council owned developments.

5. QUORUM

A Committee of a whole quorum at any regular sitting or decision meeting which will occur once every two weeks shall consist of at least eight (8) Aesthetics Committee members.

6. DECISION

Once an application is submitted, the Committee will communicate the decision to the applicant no later than 15 working days from the date of submission.

7. SCOPE OF AESTHETICS BYLAW

- a. This Bylaw is designed to regulate the design and construction of buildings within the jurisdiction of the City of uMhlathuze.
- b. This bylaw is designed to regulate the design of buildings, but not limited to, all properties in the following Land Use Zones in terms of the uMhlathuze Land Use Scheme.

C.

| Education | Institution |
|----------------------------------|-------------------------------------|
| Worship | Municipal Health & Government 1 & 2 |
| Commercial 1,2 & 3 | Mixed Use Low & Medium Impact |
| Lifestyle Centre | Business Park |
| Parkade | Office 1 & 2 |
| Service Station | Direct Access Filling Station |
| Light Industry 1 & 2 | Medium Density Residential 1& 2 |
| High Density Residential 1,2 & 3 | Waterfront Resident |
| Residential Estate | Retirement Village |
| Hotel | Resort Low & High Impact |
| Harbour Resort | Airport/ Airfield |
| Intermodal Facility | Special Zones |

- d. Prohibition and control of the submission of building plans.
- e. No person shall erect a building or make changes to a building erected on a land use zone mentioned in Section 7(c) of this bylaw without having obtained prior approval from the Aesthetics Committee.
- f. No person shall submit building plans to the office of the Building Control Officer, in terms of Section 7 of the NBR without having obtained prior approval from the Aesthetics Committee.

8. APPLICATION FOR APPROVAL

- **8.1.** Whenever an application must be submitted in terms of this Bylaw the following rules will apply:
 - a. Any registered member of the architectural, urban design, planning and engineering profession who is registered with their respective statutory professional bodies may submit an application to the Committee, in respect of any application that s/he is entitled to submit in respect of a building within the land use zones mentioned in 7(c) of this Bylaw in the City of uMhlathuze, submit concept plans, including elevations and details of materials to be used for consideration by the Aesthetics Committee before submission for approval in terms of Section 7 of the NBR.
 - b. In the event that such plans have not been submitted for approval to the Committee before submission for approval in terms of Section 7 of the NBR, or in the event that they have not been recommended for approval by the Committee, all plans relating to any property in the land use zones mentioned in 7(c) of this Bylaw will not be accepted for submission to the office of the Building Control Officer.
 - c. No submission fee is applicable to applications submitted to the Committee.
 - d. An application for approval of a building plan to the committee must, in all cases. Include the following:
 - i. Locality map;
 - ii. A site plan of the property (must include all applicable land use scheme controls);
 - iii. Parking layout
 - iv. Landscaping design
 - v. A plan or plans of all buildings on the property showing the proposed positions of the building;
 - vi. Elevations of all aspects of the buildings
 - vii. A 3D rendering
 - viii. Must be to scale showing all dimensions
 - ix. Must show colour and materials to be used
 - x. The committee may request a 3D model to be constructed
- **8.2.** Applications may only be submitted by the following people:
 - a. Representatives duly appointed in writing by companies, individuals or any other organisation who wish to develop on land designated for purposes of the above mentioned land use zones.

9. DESIGN GUIDELINES

- a. Building designs must incorporate transparent/ glass elements (glass on windows and doors) on main and street facing facades of the building.
- b. Building designs must incorporate glass at the ground level on buildings situated along pedestrian walkway (glass to be clear and unobstructed unless required for privacy purposes).
- c. Designs of buildings situated along pedestrian walkways must at the ground level, incorporate sculptural artwork and horticultural landscaping or other design features along that facade, on or against the exterior of the building.
- d. Building designs must, from the first floor and up, incorporate clear glass or other cladding systems on street facing facades (obscured/tinted glass may be used for privacy but must remain aesthetically appealing).
- e. Design of building entrances must be oriented to face public streets or prominent public area and must incorporate architectural elements such as raised corniced parapets, arches, lattice or tile work and mouldings which must be integrated into the building structure and design.
- f. Building designs must feature exterior weather protection i.e. awnings and overhangs on building facades adjacent to pedestrian walkways.
- g. Building designs must on the first floor of all street facing facades feature wall-mounted light with decorative features, such as lights with decorative shade or mounting.
- h. Building designs must incorporate architectural elements on the building façade such as decorative surfaces such as patterned concrete masonry, stone, or brick work or sculptures, mosaics and artwork.
- i. Building designs must incorporate texture into the architectural design of any street facing facade of the building to avoid monotonous surfaces.
- j. Building designs must ensure that there is change in direction or step at least at every 15m to 20m of a minimum 1.5m on any street facing building wall to prevent straight monotonous buildings.
- k. Building designs must feature alternate materials such as cladding or alternate colours at every 15m to 20m on any street facing building wall to create a break in continuity to prevent monotonous buildings.
- I. Building designs must ensure that building faces on flat-roofed buildings should have a parapet wall that is consistent with the design of the building. Roofs that flow over the top of the wall will not be acceptable.

- m. Building designs must avoid blank, massive building faces along street frontages that are monotonous.
- n. Building designs must incorporate measures that effectively and attractively screen all service utility and refuse areas.
- o. Building designs must ensure that all service doors are located on the side of the building with no direct access or view from the road. Where service doors will be visible from any street side, service areas should incorporate some decorative features guise the service doors.
- p. Building designs must ensure that all loading areas are screened from any street frontages; decorative screening walls must be incorporated into the design of the building where loading areas are located along street frontages.
- q. Building designs must ensure that all refuse areas are screened from any street frontages, decorative screening walls must be incorporated into the design of the building where refuse areas are located along street frontages.
- r. Building designs must ensure that all building services such as water pipes, sewerage, storm water drains are in ducts or covered and are not exposed from any façade of the building.
- s. Boundary walls of properties are to incorporate design elements stated in this bylaw and are limited to a height restriction of 2.1m.
- t. All designs must incorporate landscaping/horticultural elements on all public access/ gathering places, open areas and parking lots. Detailed landscaping/horticultural designs must be submitted by the applicant.
- u. All building designs with alternate colours on any street facing building must ensure that they are maintained every 7 to 8 years.

10. APPEALS

- a. Applicants aggrieved by the decision taken by the Aesthetics Committee may appeal against such decision by lodging a written appeal within 21 days from being notified of the decision.
- b. The written appeal must set out fully the grounds of the appeal.
- c. The appellant must serve the written appeal on the Deputy Municipal Manager: City Development
- d. The Accounting Officer may rule that an appeal is not valid if it was lodged outside the stipulated 21 days and does not set out fully the grounds of the appeal and

- e. The Accounting Officer must confirm receipt within 7 days.
- f. The Deputy Municipal Manager: City Development must notify the parties of the decision of the Appeal Authority within 30 days after the date of making a decision.

11. DISCRETIONARY POWERS

The Aesthetics Committee shall exercise discretionary powers to approve or refuse an application in terms of the provisions of this Bylaw.

12. INTERPRETATION OF BYLAW

If there is a conflict of interpretation between the English version of this Bylaw and a translated version, the English version prevails.

13. SHORT TITLE AND COMMENCEMENT

This By-law is called the City of uMhlathuze: Aesthetics Bylaw, 2018 and takes effect on the date of publication in the Provincial Gazette or as otherwise indicated in the publication notice."

Printed by and obtainable from the Government Printer, Bosman Street, Private Bag X85, Pretoria, 0001. Contact Centre Tel: 012-748 6200. eMail: info.egazette@gpw.gov.za Publications: Tel: (012) 748 6053, 748 6061, 748 6065