

KwaZulu-Natal Province KwaZulu-Natal Provinsie

ISIFUNDAZWE SAKWAZULU-NATALI

## Provincial Gazette • Provinsiale Koerant • Igazethi Yesifundazwe


(Registered at the post office as a newspaper) • (As 'n nuusblad by die poskantoor geregistreer) (Irejistiwee njengephephandaba eposihhovisi)

### PIETERMARITZBURG

Vol. 12

15 NOVEMBER 2018 15 NOVEMBER 2018 15 KULWEZI 2018 No. 2020

PART1 OF 2



## **IMPORTANT NOTICE:**

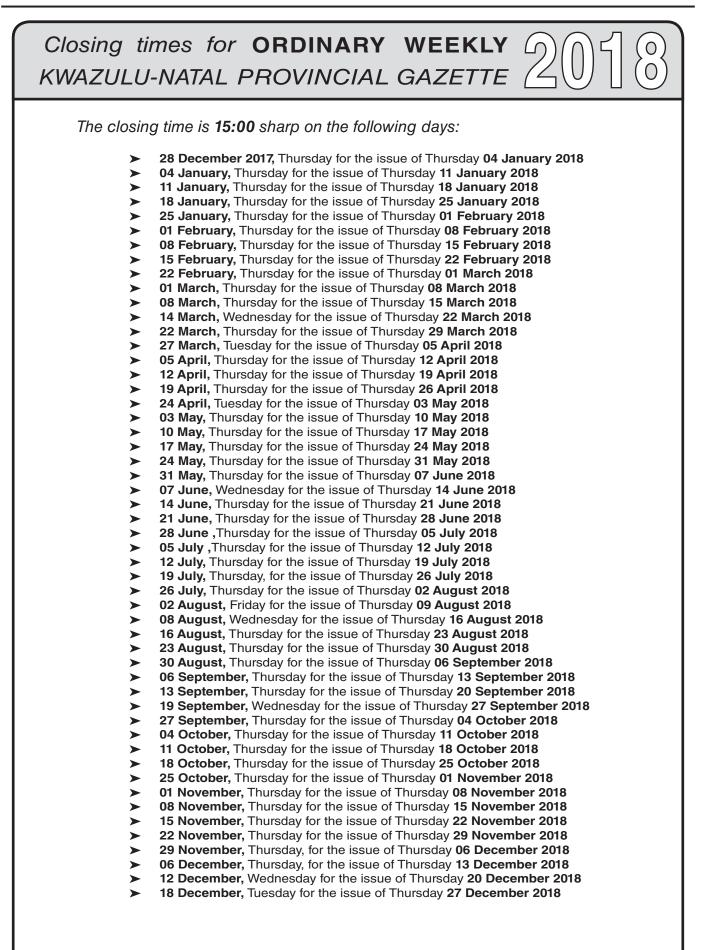
THE GOVERNMENT PRINTING WORKS WILL NOT BE HELD RESPONSIBLE FOR ANY ERRORS THAT MIGHT OCCUR DUE TO THE SUBMISSION OF INCOMPLETE / INCORRECT / ILLEGIBLE COPY.

NO FUTURE QUERIES WILL BE HANDLED IN CONNECTION WITH THE ABOVE.

#### CONTENTS

		Gazette	Page
		No.	No.
	<b>GENERAL NOTICES • ALGEMENE KENNISGEWINGS</b>		
51	KwaZulu-Natal Gaming and Betting Act, 2010 (Act No.8 of 2010): Notice of application received for relocation of primary betting business to other premises: Track and Ball (Pty) Ltd – Bookmaker		11
51	KwaZulu-Natal Dobbelary en Weddery Wet, 2010 (Wet No 8 van 2010): Kennisgewing van aansoek ontvang vir verwydering van primêre weddery besigheid na ander persele: Track and Ball (Pty) Ltd – Bookmaker		13
	<b>PROVINCIAL NOTICES • PROVINSIALE KENNISGEWINGS</b>		
129	National Environmental Management: Protected Areas Act (57/2003): This is a Correction Gazette Notice for the Kzn Provincial Gazette 370 Notice No. 2 of 14 January 2010		17
46	Road Carrier Permits: KwaZulu-Natal	2020	18

No. 2020 3



## **LIST OF TARIFF RATES** FOR PUBLICATION OF NOTICES

### **COMMENCEMENT: 1 APRIL 2018**

#### NATIONAL AND PROVINCIAL

Notice sizes for National, Provincial & Tender gazettes 1/4, 2/4, 3/4, 4/4 per page. Notices submitted will be charged at R1008.80 per full page, pro-rated based on the above categories.

Pricing for National, Provincial - Variable Priced Notices					
Notice Type	Page Space	New Price (R)			
Ordinary National, Provincial	1/4 - Quarter Page	252.20			
Ordinary National, Provincial	2/4 - Half Page	504.40			
Ordinary National, Provincial	3/4 - Three Quarter Page	756.60			
Ordinary National, Provincial	4/4 - Full Page	1008.80			

#### **EXTRA-ORDINARY**

All Extra-ordinary National and Provincial gazette notices are non-standard notices and attract a variable price based on the number of pages submitted.

The pricing structure for National and Provincial notices which are submitted as **Extra ordinary submissions** will be charged at R3026.32 per page.

The **Government Printing Works** (**GPW**) has established rules for submitting notices in line with its electronic notice processing system, which requires the use of electronic *Adobe* Forms. Please ensure that you adhere to these guidelines when completing and submitting your notice submission.

#### **CLOSING TIMES FOR ACCEPTANCE OF NOTICES**

- 1. The *Government Gazette* and *Government Tender Bulletin* are weekly publications that are published on Fridays and the closing time for the acceptance of notices is strictly applied according to the scheduled time for each gazette.
- 2. Please refer to the Submission Notice Deadline schedule in the table below. This schedule is also published online on the Government Printing works website <u>www.gpwonline.co.za</u>

All re-submissions will be subject to the standard cut-off times. <u>All notices received after the closing time will be rejected</u>.

Government Gazette Type	Publication Frequency	Publication Date	Submission Deadline	Cancellations Deadline
National Gazette	Weekly	Friday	Friday 15h00 for next Friday	Tuesday, 15h00 - 3 working days prior to publication
Regulation Gazette	Weekly	Friday	Friday 15h00 for next Friday	Tuesday, 15h00 - 3 working days prior to publication
Petrol Price Gazette	Monthly	Tuesday before 1st Wednesday of the month	One day before publication	1 working day prior to publication
Road Carrier Permits	Weekly	Friday	Thursday 15h00 for next Friday	3 working days prior to publication
Unclaimed Monies (Justice, Labour or Lawyers)	January / September 2 per year	Last Friday	One week before publication	3 working days prior to publication
Parliament (Acts, White Paper, Green Paper)	As required	Any day of the week	None	3 working days prior to publication
Manuals	Bi- Monthly	2nd and last Thursday of the month	One week before publication	3 working days prior to publication
State of Budget (National Treasury)	Monthly	30th or last Friday of the month	One week before publication	3 working days prior to publication
Extraordinary Gazettes	As required	Any day of the week	Before 10h00 on publication date	Before 10h00 on publication date
Legal Gazettes A, B and C	Weekly	Friday	One week before publication	Tuesday, 15h00 - 3 working days prior to publication
Tender Bulletin	Weekly	Friday	Friday 15h00 for next Friday	Tuesday, 15h00 - 3 working days prior to publication
Gauteng	Weekly	Wednesday	Two weeks before publication	3 days <b>after</b> submission deadline
Eastern Cape	Weekly	Monday	One week before publication	3 working days prior to publication
Northern Cape	Weekly	Monday	One week before publication	3 working days prior to publication
North West	Weekly	Tuesday	One week before publication	3 working days prior to publication
KwaZulu-Natal	Weekly	Thursday	One week before publication	3 working days prior to publication
Limpopo	Weekly	Friday	One week before publication	3 working days prior to publication
Mpumalanga	Weekly	Friday	One week before publication	3 working days prior to publication

Government Gazette Type	Publication Frequency	Publication Date	Submission Deadline	Cancellations Deadline
Gauteng Liquor License Gazette	Monthly	Wednesday before the First Friday of the month	Two weeks before publication	3 working days <b>after</b> submission deadline
Northern Cape Liquor License Gazette	Monthly	First Friday of the month	Two weeks before publication	3 working days <b>after</b> submission deadline
National Liquor License Gazette	Monthly	First Friday of the month	Two weeks before publication	3 working days <b>after</b> submission deadline
Mpumalanga Liquor License Gazette	Bi-Monthly	Second & Fourth Friday	One week before publication	3 working days prior to publication

#### EXTRAORDINARY GAZETTES

3. *Extraordinary Gazettes* can have only one publication date. If multiple publications of an *Extraordinary Gazette* are required, a separate Z95/Z95Prov *Adobe* Forms for each publication date must be submitted.

#### NOTICE SUBMISSION PROCESS

- 4. Download the latest *Adobe* form, for the relevant notice to be placed, from the **Government Printing Works** website <u>www.gpwonline.co.za</u>.
- 5. The *Adobe* form needs to be completed electronically using *Adobe Acrobat / Acrobat Reader*. Only electronically completed *Adobe* forms will be accepted. No printed, handwritten and/or scanned *Adobe* forms will be accepted.
- 6. The completed electronic *Adobe* form has to be submitted via email to <u>submit.egazette@gpw.gov.za</u>. The form needs to be submitted in its original electronic *Adobe* format to enable the system to extract the completed information from the form for placement in the publication.
- 7. Every notice submitted **must** be accompanied by an official **GPW** quotation. This must be obtained from the *eGazette* Contact Centre.
- 8. Each notice submission should be sent as a single email. The email **must** contain **all documentation relating to a particular notice submission**.
  - 8.1. Each of the following documents must be attached to the email as a separate attachment:
    - 8.1.1. An electronically completed *Adobe* form, specific to the type of notice that is to be placed.
      - 8.1.1.1. For National *Government Gazette* or *Provincial Gazette* notices, the notices must be accompanied by an electronic Z95 or Z95Prov *Adobe* form
      - 8.1.1.2. The notice content (body copy) **MUST** be a separate attachment.
    - 8.1.2. A copy of the official **Government Printing Works** quotation you received for your notice. (*Please see Quotation section below for further details*)
    - 8.1.3. A valid and legible Proof of Payment / Purchase Order: **Government Printing Works** account customer must include a copy of their Purchase Order. **Non-Government Printing Works** account customer needs to submit the proof of payment for the notice
    - 8.1.4. Where separate notice content is applicable (Z95, Z95 Prov and TForm 3, it should **also** be attached as a separate attachment. (*Please see the Copy Section below, for the specifications*).
    - 8.1.5. Any additional notice information if applicable.

- 9. The electronic *Adobe* form will be taken as the primary source for the notice information to be published. Instructions that are on the email body or covering letter that contradicts the notice form content will not be considered. The information submitted on the electronic *Adobe* form will be published as-is.
- 10. To avoid duplicated publication of the same notice and double billing, Please submit your notice **ONLY ONCE.**
- 11. Notices brought to **GPW** by "walk-in" customers on electronic media can only be submitted in *Adobe* electronic form format. All "walk-in" customers with notices that are not on electronic *Adobe* forms will be routed to the Contact Centre where they will be assisted to complete the forms in the required format.
- 12. Should a customer submit a bulk submission of hard copy notices delivered by a messenger on behalf of any organisation e.g. newspaper publisher, the messenger will be referred back to the sender as the submission does not adhere to the submission rules.

#### QUOTATIONS

- 13. Quotations are valid until the next tariff change.
  - 13.1. Take note: GPW's annual tariff increase takes place on 1 April therefore any quotations issued, accepted and submitted for publication up to 31 March will keep the old tariff. For notices to be published from 1 April, a quotation must be obtained from GPW with the new tariffs. Where a tariff increase is implemented during the year, GPW endeavours to provide customers with 30 days' notice of such changes.
- 14. Each quotation has a unique number.
- 15. Form Content notices must be emailed to the eGazette Contact Centre for a quotation.
  - 15.1. The *Adobe* form supplied is uploaded by the Contact Centre Agent and the system automatically calculates the cost of your notice based on the layout/format of the content supplied.
  - 15.2. It is critical that these *Adobe* Forms are completed correctly and adhere to the guidelines as stipulated by **GPW**.

#### 16. APPLICABLE ONLY TO GPW ACCOUNT HOLDERS:

- 16.1. GPW Account Customers must provide a valid GPW account number to obtain a quotation.
- 16.2. Accounts for **GPW** account customers **must** be active with sufficient credit to transact with **GPW** to submit notices.
  - 16.2.1. If you are unsure about or need to resolve the status of your account, please contact the GPW Finance Department prior to submitting your notices. (If the account status is not resolved prior to submission of your notice, the notice will be failed during the process).

#### 17. APPLICABLE ONLY TO CASH CUSTOMERS:

- 17.1. Cash customers doing **bulk payments** must use a **single email address** in order to use the **same proof of payment** for submitting multiple notices.
- 18. The responsibility lies with you, the customer, to ensure that the payment made for your notice(s) to be published is sufficient to cover the cost of the notice(s).
- 19. Each quotation will be associated with one proof of payment / purchase order / cash receipt.

19.1. This means that the quotation number can only be used once to make a payment.

#### COPY (SEPARATE NOTICE CONTENT DOCUMENT)

- 20. Where the copy is part of a separate attachment document for Z95, Z95Prov and TForm03
  - 20.1. Copy of notices must be supplied in a separate document and may not constitute part of any covering letter, purchase order, proof of payment or other attached documents.

The content document should contain only one notice. (You may include the different translations of the same notice in the same document).

20.2. The notice should be set on an A4 page, with margins and fonts set as follows:

Page size = A4 Portrait with page margins: Top = 40mm, LH/RH = 16mm, Bottom = 40mm; Use font size: Arial or Helvetica 10pt with 11pt line spacing;

Page size = A4 Landscape with page margins: Top = 16mm, LH/RH = 40mm, Bottom = 16mm; Use font size: Arial or Helvetica 10pt with 11pt line spacing;

#### CANCELLATIONS

- 21. Cancellation of notice submissions are accepted by GPW according to the deadlines stated in the table above in point 2. Non-compliance to these deadlines will result in your request being failed. Please pay special attention to the different deadlines for each gazette. Please note that any notices cancelled after the cancellation deadline will be published and charged at full cost.
- 22. Requests for cancellation must be sent by the original sender of the notice and must accompanied by the relevant notice reference number (N-) in the email body.

#### **A**MENDMENTS TO NOTICES

23. With effect from 01 October 2015, GPW will not longer accept amendments to notices. The cancellation process will need to be followed according to the deadline and a new notice submitted thereafter for the next available publication date.

#### REJECTIONS

- 24. All notices not meeting the submission rules will be rejected to the customer to be corrected and resubmitted. Assistance will be available through the Contact Centre should help be required when completing the forms. (012-748 6200 or email <u>info.egazette@gpw.gov.za</u>). Reasons for rejections include the following:
  - 24.1. Incorrectly completed forms and notices submitted in the wrong format, will be rejected.
  - 24.2. Any notice submissions not on the correct Adobe electronic form, will be rejected.
  - 24.3. Any notice submissions not accompanied by the proof of payment / purchase order will be rejected and the notice will not be processed.
  - 24.4. Any submissions or re-submissions that miss the submission cut-off times will be rejected to the customer. The Notice needs to be re-submitted with a new publication date.

#### **A**PPROVAL OF NOTICES

- 25. Any notices other than legal notices are subject to the approval of the Government Printer, who may refuse acceptance or further publication of any notice.
- 26. No amendments will be accepted in respect to separate notice content that was sent with a Z95 or Z95Prov notice submissions. The copy of notice in layout format (previously known as proof-out) is only provided where requested, for Advertiser to see the notice in final Gazette layout. Should they find that the information submitted was incorrect, they should request for a notice cancellation and resubmit the corrected notice, subject to standard submission deadlines. The cancellation is also subject to the stages in the publishing process, i.e. If cancellation is received when production (printing process) has commenced, then the notice cannot be cancelled.

#### **GOVERNMENT PRINTER INDEMNIFIED AGAINST LIABILITY**

- 27. The Government Printer will assume no liability in respect of-
  - 27.1. any delay in the publication of a notice or publication of such notice on any date other than that stipulated by the advertiser;
  - 27.2. erroneous classification of a notice, or the placement of such notice in any section or under any heading other than the section or heading stipulated by the advertiser;
  - 27.3. any editing, revision, omission, typographical errors or errors resulting from faint or indistinct copy.

#### LIABILITY OF ADVERTISER

28. Advertisers will be held liable for any compensation and costs arising from any action which may be instituted against the Government Printer in consequence of the publication of any notice.

#### **C**USTOMER INQUIRIES

Many of our customers request immediate feedback/confirmation of notice placement in the gazette from our Contact Centre once they have submitted their notice – While **GPW** deems it one of their highest priorities and responsibilities to provide customers with this requested feedback and the best service at all times, we are only able to do so once we have started processing your notice submission.

**GPW** has a 2-working day turnaround time for processing notices received according to the business rules and deadline submissions.

Please keep this in mind when making inquiries about your notice submission at the Contact Centre.

- 29. Requests for information, quotations and inquiries must be sent to the Contact Centre ONLY.
- 30. Requests for Quotations (RFQs) should be received by the Contact Centre at least **2 working days** before the submission deadline for that specific publication.

#### **PAYMENT OF COST**

- 31. The Request for Quotation for placement of the notice should be sent to the Gazette Contact Centre as indicated above, prior to submission of notice for advertising.
- 32. Payment should then be made, or Purchase Order prepared based on the received quotation, prior to the submission of the notice for advertising as these documents i.e. proof of payment or Purchase order will be required as part of the notice submission, as indicated earlier.
- 33. Every proof of payment must have a valid **GPW** quotation number as a reference on the proof of payment document.
- 34. Where there is any doubt about the cost of publication of a notice, and in the case of copy, an enquiry, accompanied by the relevant copy, should be addressed to the Gazette Contact Centre, **Government Printing Works**, Private Bag X85, Pretoria, 0001 email: <u>info.egazette@gpw.gov.za</u> before publication.
- 35. Overpayment resulting from miscalculation on the part of the advertiser of the cost of publication of a notice will not be refunded, unless the advertiser furnishes adequate reasons why such miscalculation occurred. In the event of underpayments, the difference will be recovered from the advertiser, and future notice(s) will not be published until such time as the full cost of such publication has been duly paid in cash or electronic funds transfer into the **Government Printing Works** banking account.
- 36. In the event of a notice being cancelled, a refund will be made only if no cost regarding the placing of the notice has been incurred by the **Government Printing Works**.
- 37. The **Government Printing Works** reserves the right to levy an additional charge in cases where notices, the cost of which has been calculated in accordance with the List of Fixed Tariff Rates, are subsequently found to be excessively lengthy or to contain overmuch or complicated tabulation.

#### **PROOF OF PUBLICATION**

- 38. Copies of any of the *Government Gazette* or *Provincial Gazette* can be downloaded from the **Government Printing Works** website <u>www.gpwonline.co.za</u> free of charge, should a proof of publication be required.
- 39. Printed copies may be ordered from the Publications department at the ruling price. The **Government Printing Works** will assume no liability for any failure to post or for any delay in despatching of such *Government Gazette*(s)

#### **GOVERNMENT PRINTING WORKS CONTACT INFORMATION**

Physical Address:	Postal Address:	GPW Banking Details:
Government Printing Works	Private Bag X85	Bank: ABSA Bosman Street
149 Bosman Street	Pretoria	Account No.: 405 7114 016
Pretoria	0001	Branch Code: 632-005
For Gazette and Notice submiss	E-mail: submit.egazette@gpw.gov.za	
For queries and quotations, con	tact: Gazette Contact Centre:	E-mail: info.egazette@gpw.gov.za
		Tel: 012-748 6200
Contact person for subscribers:	: Mrs M. Toka:	E-mail: subscriptions@gpw.gov.za
		Tel: 012-748-6066 / 6060 / 6058
		Fax: 012-323-9574

## GENERAL NOTICES • ALGEMENE KENNISGEWINGS

#### **NOTICE 51 OF 2018**



#### KWAZULU-NATAL GAMING AND BETTING BOARD

## NOTICE OF APPLICATION RECEIVED FOR RELOCATION OF PRIMARY BETTING BUSINESS TO OTHER PREMISES

In terms of sections 4 (1) (b) and 4 (3), read with section 4 (4) of the Promotion of Administrative Justice Act, 2000 (Act No.3 of 2000) as amended, notice is hereby given of application in terms of Sections 44 (1) read with section 120 (1) of the KwaZulu-Natal Gaming and Betting Act, 2010 (Act No.8 of 2010) for relocation of the below mentioned primary betting business, the full particulars of applicants are set out in the table below:

APPLICANT AND TYPE OF LICENCE	CURRENT LOCATION OF PREMISES	PROPOSED LOCATION OF PREMISES
1. Track and Ball (Pty)	Savera Hotel, 17 Oak Avenue,	Shop F201, Umlazi Megacity, 50
Ltd - Bookmaker	Chatsworth	Griffiths Mxenge Highway, Umlazi

#### 1. Public inspection of application

The above mentioned application will be subjected to any ruling by the Board to the contrary in accordance with the provisions of section 34 (2) to (3) of the KwaZulu-Natal Gaming and Betting Act No. 08 of 2010, be open for public inspection at the offices of the Board at either of the addresses mentioned below for the period from **15 November 2018 to 02 January 2019**.

KwaZulu-Natal Gaming & Betting Board 1 George MacFarlane Drive Redlands Estate Wembley Pietermaritzburg 3201 Or

KwaZulu-Natal Gaming & Betting Board 22 Dorothy Nyembe Road 18<sup>th</sup> Floor Marine Building Durban 4000

#### 2. Invitation to lodge representations

Interested persons are hereby invited to lodge any representations in respect of this application by no later than **16:00** on the **02<sup>nd</sup> January 2019**. Representations should be in writing and must contain at least the following information:

- (a) The name of the applicant to whom the representations relate.
- (b) The ground(s) on which representations are made.
- (c) The name, address telephone number of the person submitting the representations.
- (d) An indication as to whether or not the person making the representations wishes to make oral representations should the Board later decide to hold a public hearing into the application.

Any representations that do not contain all of the information referred to in paragraph 3 above, will be deemed not to have been lodged with the Board and will not be considered by the Board.

Representations should be addressed to:

KwaZulu-Natal Gaming & Betting Board 1 George MacFarlane Drive Redlands Estate Wembley Pietermaritzburg 3201

Or faxed to: (033) 342 7853.

**KENNISGEWING 51 VAN 2018** 



#### KWAZULU-NATAL DOBBELARY EN WEDDERY RAAD

#### KENNISGEWING VAN AANSOEK ONTVANG VIR VERWYDERING VAN PRIMÊRE WEDDERY BESIGHEID NA ANDER PERSELE

Ingevolge van artikel 4 (1) (b) en 4 (3), saamgelees met artikel 4 (4) van die Promotion of Administrative Justice Act, 2000 (Act No.3 of 2000) soos gewysig, kennisgewing word hiermee gegee van die aansoek ontvang ingevolge artikels 44 (1) en 120 (1) van die KwaZulu-Natal Dobbelary en Weddery Wet, 2010 (Wet No 8 van 2010) vir die hervestiging van die onderstaande primêre weddery besigheid, die volledige besonderhede van die aansoeker word in die tabel hieronder uiteengesit:

APPLICANT EN SOORT LISENSIE	HUIDIGE ADRES	VOORGESTELDE ADRES
1. Track and Ball (Pty)	Savera Hotel, 17 Oak Avenue,	Shop F201, Umlazi Megacity, 50
Ltd - Bookmaker	Chatsworth	Griffiths Mxenge Highway, Umlazi

#### 1. Openbare inspeksie van aansoek

Die aansoek lê, behoudens enige teenstrydige reëling deur die raad in ooreenstemming met die bepalings van artikel 34(2) om (3) van die KwaZulu-Natal Dobbelary en Weddery Wet, 2010 (Wet No. 08 van 2010), vir openbare inspeksie ter insae by die kantoor van die Raad by die ondergemelde adres vir die tydperk van **15** November 2018 om 02 Januarie 2019.

KwaZulu-Natal Gaming & Betting Board 1 George MacFarlane Drive Redlands Estate Wembley Pietermaritzburg 3201 Or

KwaZulu-Natal Gaming & Betting Board 22 Dorothy Nyembe Street 18<sup>th</sup> Floor, Marine Building DURBAN, 4001

#### 3. Uitnodiging om vertoë te rig

Belanghebbende persone word hierby uitgenooi om enige vertoë ten opsigte van die aansoeker te rig teen nie later as **16:00** op **02 Januarie 2019**. Vertoë moet skriftelik geskied en moet minstens die volgende inligting bevat:

- (a) Die name van die aansoeker waarop die vertoë betrekking het;
- (b) Die grond(e) waarop die vertoë berus;
- (c) Die naam, adres en telefoonnommer van die persoon wat die vertoë rig en
- (d) 'n Aanduiding of die persoon wat die vertoë rig ook mondelikse vertoë wil rig, aldan nie, wanneer die raad die aansoek aanhoor.

Enige vertoë wat nie al die besonderhede bevat wat in paragraaf 3 vermeld word nie, sal geag word nie by die raad ingedien te wees nie en sal nie deur die raad oorweeg word nie..

Vertoë moet gerig word aan:

Die Hoof- Uitvoerende Beampte KwaZulu-Natal Dobbelary en Weddery Raad 1 George MacFarlane Drive Redlands Estate Wembley Pietermaritzburg 3201

Of per faks gestuur word na: (033) 342-7853





#### IBHODI YEZOKUGEMBULA YAKWAZULU-NATALI

#### ISAZISO NGESICELO ESAMUKELIWE SOKUSHINTSHWA KWENDAWO YOKUSEBENZELA

Ngokwesigaba 4 (1)(b) no 4 (3), sifundwa nesigaba 4 (4) ngaphansi koMthetho okhuthaza ukwaziswa koMphakathi (uMthetho No. 3 ka 2000), nangokwe sigaba 44 (1) kanye nesigaba 120 (1) ngaphansi koMthetho wezokuGembula waKwaZulu-Natali, (uMthetho No. 08 ka 2010), ngalokhu lapha kunikezwa isaziso ngezicelo sokushintshwa kwezindawo zokugembula. Ngenzansi igama lezinkampani ezifake izicelo kanye namakheli azo:

UMFAKISICELO NOHLOBO LWELAYISENSE	INDAWO YOKUSEBENZELA YAMANJE	INDAWO OKUZOTHUTHELWA KUYONA
1. Track and Ball (Pty)	Savera Hotel, 17 Oak Avenue,	Shop F201, Umlazi Megacity, 50
Ltd - Bookmaker	Chatsworth	Griffiths Mxenge Highway, Umlazi

#### 1. Ukuhlolwa kwesicelo ngumphakathi

Lezi zicelo ezibalulwe ngenhla, kuye ngokuhambisana nanoma yisiphi isinqumo seBhodi esiphikisayo ngokwezinhlinzeko zesigaba 34 (2) kuya ku (3) soMthetho wezokuGembula waKwaZulu-Natali ka 2010 (uMthetho No. 08 ka 2010), zizovuleleka ukubonwa ngumphakathi emahhovisi eBhodi kuleli kheli elibhalwe ngezansi kusukela ngomhlaka **15 kuLwezi 2018** kuya kumhlaka **02 kuMasingana 2019**:

KwaZulu-Natal Gaming & Betting Board 1 George MacFarlane Drive Redlands Estate Wembley Pietermaritzburg 3201

Or

KwaZulu-Natal Gaming & Betting Board 22 Dorothy Nembe Street 18<sup>th</sup> Floor, Marine Building Durban 4001

#### 16 No. 2020

#### 2. Isimemo sokwenza izethulo

Abantu abanentshisekelo bayamenywa ukuba benze izethulo ungakadluli umhlaka **02 kuMasingana 2019** ngaphambi **kwehora lesine ntambama**. Izethulo kufanele zibhalwe futhi zibe nalemininingwane elandelayo:

- (a) Igama lomfakisicelo izethulo eziqondene naye;
- (b) Izizathu izethulo ezenziwa ngaphansi kwazo;
- (c) Igama, ikheli kanye nenombolo yocingo yomuntu oletha izethulo; kanye;
- (d) Nokubalula ukuthi umuntu owenza izethulo uyafisa ukwenza izethulo ngomlomo uma iBhodi lingase licabange ukuvula isigcawu somphakathi sokulalelwa kwalesisicelo.

Noma iziphi izethulo ezingaluqukethe lonke lolu lwazi olubalulwe endimeni 3 ngenhla zizothathwa ngokuthi azikaze zethulwe kwiBhodi futhi iBhodi angeke izicubungule.

#### Izethulo kufanele zithunyelwe ku:

KwaZulu-Natal Gaming & Betting Board 1 George MacFarlane Drive Redlands Estate Wembley Pietermaritzburg 3201

Noma zithunyelwe ngesikhahlamezi kule nombolo: (033) 342 7853

### PROVINCIAL NOTICES • PROVINSIALE KENNISGEWINGS

#### **PROVINCIAL NOTICE 129 OF 2018**

## ECONOMIC DEVELOPMENT, TOURISM AND ENVIRONMENTAL AFFAIRS KWAZULU-NATAL PROVINCE

### NATIONAL ENVIRONMENTAL MANAGEMENT: PROTECTED AREAS ACT, 2003 (ACT NO. 57 OF 2003)

# THIS IS A CORRECTION GAZETTE NOTICE FOR THE KZN PROVINCIAL GAZETTE 370 NOTICE NO. 2 OF 14 JANUARY 2010

Provincial Gazette 370 Notice 2 of 14 January 2010 declared the **Mount Gilboa Nature Reserve** in terms of section 23(1) of the National Environmental Management: Protected Areas Act 57 of 2003.

#### PN 2 of 14 January 2010 is hereby amended by the:

- a) Insertion of the words "specified parts of the" directly before the words "land described as";
- b) Insertion of the words "A part of" directly before the words "The property known as";
- c) Insertion of the words "the part forming" directly before the words "the nature reserve comprising";
- d) Insertion of the words "the Farm" directly before the words "Balmoral"; "Talevera"; and "Burnside";
- e) Substitution of the words "Title Deed T05/23270(07)"; "Title Deed T05/2327(08)"; "T05/23270(27)";
  "T05/23270(12)"; "T05/23270(20)"; "T05/23270(21)"; "T05/23270(22)"; and "T05/23270(24)" with the words "Title Deed T40384/2012";
- f) Substitution of the number "53.3023" with the number "59.3023";
- g) Substitution of the number "21575" with the number "2157"; and
- h) Substitution of the words "Remainder of Portion 1" with the words "Portion 1".

			<b>transport</b> Department: Transport Province of KwaZulu-Nata	1			GAZETTE LGKZNG29-2018- OCT REGION: ALL
1)	Ap	plication N	umber: APP0092544		2)	Gazette Number: LG	KZNG29-2018-OCT
3)	Apj ID I	plicant: BE NO. 61080	MIYA	DCIATION	4)	Applicant Address: 73183 MHLANGANYE CATO RIDGE KWA ZULU NATAL 3680	
5)			n <b>ce Holder:</b> NOT APPLICA PPLICABLE	BLE	6)	Existing Licence Hol NOT APPLICABLE	der Address:
7)	Тур	pe of appli	cation: NEW OPERATING	LICENCE	8)	Operating Licence N	umber: NOTAVAILABLE
9)			MINIBUS TAXI		10)	1 X 9-16 (SEATED) +	0 (STANDING)
11)	Reg	gion: UMG	UNGUNDLOVU				
12.1		SCHOOL, THE BRID KWAXIMB FROM KW	SUNDUZI (KWAXIMBA) TA TURN LEFT TO MUTHI RO GE (UMNGENI) UNTIL ETH A TAXI RANK. AXIMBA TAXI RANK JOIN RIVE, TURN RIGHT R103, <sup>-</sup>	AD (MVWENI) RE EKU STORE, TUI M52 (MAGAYISA	ETURN RN BA ROAD	I TO M54 PICK AND DI CK TO D1004, TURN F	ROP, TURN LEFT CROSS RIGHT INTO M54 UNTIL IRN RIGHT TO EDDIE
12.2	-		JZI TO PIETERMARITZBUF		U CAI	O RIDGE TAXITANK	DIRECT AND RETORN.
		FROM UM TURN LEF BRIDGE (I TAXI RAN TO EDDIE DROP TUI ENTER CH STREET,	SUNDUZI (KWAXIMBA) TA T TO MUTHI ROAD (MVWE JMNGENI) ETHEKU STORI K. FROM KWAXIMBA TAXI HAGAN DRIVE, TURN RIG RN RIGHT TO UMLAAD RC HEF ALBERT LUTHULI TUI FURN LFT TO PIETERMAR E TERMINAL NO.1 TAXI RA	XI RANK RIGHT I ENI) RETURN TO E, TURN BACK TO RANK JOIN M52 HT R103, TURN AD INTO N3 TUR RN RIGHT INTO L ITZ, TURN RIGHT	M54 F O D100 (MAG) RIGHT N LEF ANGA T TO B	PICK AND DROP, TURI 04, TURN RIGHT INTO AYISA ROAD) PICK AN INTO N3 TURN LEFT TALEN PATON AVEN LIBALELE STREET, TU OSHOFF STREET, TU	N LEFT CROSS THE M54 UNTIL KWAXIMBA ND DROP, TURN RIGHT INTO R603 PICK UP AND UE DROP OFF ONLY TURN LEFT RETIEF
		(KWAMDL PICK UP A TO ENTER UP UNTIL OFF ONLY RETIEF S	UMSUNDUZI (KWAXIMBA) ULI), TURN LEFT NAGLE E ND DROP, TURNRIGHT TO THE PICK POINT NO.3 (K R103 PICK UP AND DROP ENTER CHIEF ALBERT LI REET, TURN LEFT TO PIE HAFFEJEE STREET, TURN	DAM ROAD (M52) D MBAVA & NAGI WAMDLULI), TUF , TURN RIGHT IN JTHULI TURN RIG TERMARITZ, TU	PASS LE DAI RN RIC TO N3 GHT IN RN RIC	NO.8,NO.7,NO.6,NO.5 M PICK UP DROP AND GHT CROSS THE BRID TURN LEFT TO ALEN NTO LANGA LIBALELE GHT TO BOSHOFF ST	5,NO.4,NO.3,NO.2,NO.1 D TURN BACK INTO M52 DGE STRICTLY NO PICK I PATON AVENUE DROP EL STREET, TURN LEFT REET, TURN RIHGT
		NÓ.1 PAS INCHANG INTO R603 AVENUE I TURN LEF RIGHT HC	UMSUNDUZI (KWAXIMBA S ISITHUMBA TOUISM, PA A NO PICK UP, ENTER RAI B PICK UP AND DROP TUR DROP OFF ONLY ENTER C T RETIEF STREET, TURN SSEEN HAFFEJJEE STRE ND RETURN.	SS INTONGELA S DHOR, R103 PICH N RIGHT TO UMI HIEF ALBERT LU LEFT TO PIETER	SCHO (UP A LAAS I JTHUL MARI <sup>-</sup>	DL (ISIKHELEKEHLE) , ND DROP TURN RIGH ROAD INTO N3 TURN I TURN RIGHT INTO L TZ, TURN RIGHT TO B	JOIN R103 PASS HT INTO N3 TURN LEFT LEFT TO ALEN PATON ANGA LIBALELE STREET, OSHOFF STREET, TURN

		<b>transport</b> Department: Transport Province of KwaZulu-Natal	GAZETTE LGKZNG29-2018- OCT REGION: ALL
12.3	CATO RID	OGE TO PIETERMARITZBURG	
	RIGHT TC ALBERT L TO PIETE	TO RIDGE TAXI RANK TURN RIGHT INTO N3 TURN LEFT INTO R603 P O UMLAAS ROAD INTO N3 TURN LEFT TO ALEN PATON AVENUE DROF UTHULI TURN RIGHT INTO LANGA LIBALELE STREET, TURN LEFT RE RMARITZ, TURN RIGHT TO BOSHOFF STREET, TURN RIGHT HOSEEN FT HOOSEN HAFFEJEE TERMINAL NO.1 TAXI RANK.	P OFF ONLY ENTER CHIEF TIEF STREET, TURN LEFT
	OUTBOUN	ND	
		XI RANK INTO HAFFWJEE STREET, TURN RIGHT MASUKWANA ROAD AD, TURN RIGHT INTO N3, TURN LEFT R103, AND TURN LEFT TO CAT	
12.4	FROM UM TURN LEF BRIDGE (I KWAXIMB TURN RIG	ZI TO CAMPERDOWN ISUNDUZI (KWAXIMBA) TAXI RANK RIGHT INTO M54 PASS EMKHAMB. FT TO MUTHI ROAD (MVWENI) RETURN TO M54 PICK AND DROP, TUR UMNGENI) UNTIL ETHEKU STORE, TURN BACK TO D1004, TURN RIGH A TAXI RANK. FROM KWAXIMBA TAXI RANK JOIN M52 (MAGAYISA RO GHT TO EDDIE HAGAN DRIVE, TURN RIGHT R103, TURN RIGHT INTO N GHT INTO R603 INTO CAMPERDOWN TAXI RANK DIRECT AND RETURI	RN LEFT CROSS THE IT INTO M54 UNTIL DAD) PICK AND DROP, N3 TURN LEFT INTO R603,
12.5	LEFT MAS RIGHT TC MZOMUN PICK UP A TO M52, T AND DRO ONLY EN STREET,	UKUKUSWENI RANK (KWANYONI) TO SIHONQANE DRIVE PASS AT JU SHAYIBOMVU ROAD TO KWAJABULA LION PARK ROAD RETURN TO S MAKHANDA ROAD, TURN RIGHT TO MANQATHA ROAD (SIWENI) ANI YE ROAD, TURN LEFT TO SIHONQANE DRIVE, TURN LEFT INTO MAKA AND DROP, TURN LEFT TO SIHONQANE DRIVE, TURN LEFT INTO VON TURN RIGHT PICK UP AND DROP R103, TURN RIGHT INTO N3 TURN L P TURN RIGHT TO UMLAAS ROAD INTO N3 TURN LEFT TO ALAN PAT TER CHIEF ALBERT LUTHULI TURN RIGHT INTO LANGALIBALELE STR TURN LEFT TO PIETERMARITZ, TURN RIGHT TO BOSHOFF STREET, E STREET, TURN LEFT HOOSEN HAFFEJJEE TERMINAL NO.1 TAXI RA	SIHONQANE DRIVE, TURN D RETURN LEFT TO ATI ROAD NCONCOSI NON ROAD, TURN RIGHT EFT INTO R603 PICK UP ON AVENUE DROP OFF REET, TURN LEFT RETIEF TURN RIGHT HOSEEN
12.6	MASHAYI TO MAKH ROAD, TU DROP, TU SIHONQA	UKUSWENI RANK (KWANYONI) TO SIHONQANE DIVE PASS ST JULIU BOBU ROAD TO KWAJABULA LION PARK ROAD RETURN TO SIHONQ ANDA ROAD,TURN RIGHT TO MAQATHA ROAD(SIWENI) AND RETURN IRN LEFT TO SIHONQANE DRIVE,TURN LEFT TO MAKATI ROAD NCON IRN LEFT TO SIHONQANE DRIVE, TURN LEFT INTO VONONO ROAD, T NE ROAD, TURN RIGHT INTO MANQINI ROAD, TURN RIGHT TO M52, T 03, TURN RIGHT INTO CATO RIDGE TAXI DIRECT AND RETURN.	ANE DRIVE, TURN RIGHT I LEFT TO MZOMUNYE ICOSI PICK UP AND TUEN RIGHT INTO

K	24			
2		transport Department:		GAZETTE
2		Transport		LGKZNG29-2018- OCT
	AND SURVICE SAUK	Province of KwaZulu-Natal		REGION: ALL
1)	Application I	Number: APP0099508	2)	Gazette Number: LGKZNG29-2018-OCT
3)	Applicant: K ID NO. 72062 Association:		4)	Applicant Address: P O BOX 1848 OSIZWENI KWAZULU-NATAL 2940
5)	Existing Lice ID NO. 62030	ence Holder: SV KUNENE 045542085	6)	Existing Licence Holder Address: P.O BOX 81023 OSIZWENI 2952
7)		ication: DECEASED TRANSFER AND NEW LICENCE AND CONVERSION	8)	Operating Licence Number: 1250005
9)	Vehicle Type	e: MINIBUS	10)	1 X 15 (SEATED) + 0 (STANDING)
11)	Region: AMA			
12.1	NEWCAS	TLE TO BENONI		
12.2	PROCEEI VOLKSRU PROCEEI TO STAN AND PRO AND TUR LEFT TO SECOND TURN RIC PROCEEI ROAD AN TO BENO TO LIVER AND TUR R51 TO F R103 ANE NEWCAS TURN RIC	D TILL INTERSECTION AND TURN LEFT TO JST AND JOIN N11 NATIONAL ROAD PROCE D TILL JOUBERT STREET AND TURN LEFT DERTON PROCEED TILL BOTHA STREET IN DEED TILL LOMBARD STREET AND TURN IN N LEFT TO BOUMANN STREET AND TURN IN N LEFT TO BOUMANN STREET AND TURN IN AVENUE AND TURN RIGHT TO TAXI ? RAN GHT TO SECOND STREET AND TURN LEFT D TILL R51 TO BENONI AND TURN RIGHT TO D TURN LFT TO WILSTAERD AVENUE TUR NI RANK NEAR THE STATION FROM BENON POOL ROAD AND TURN LEFT TO LANCHES N RIGHT TO BARRY MARIAS ROAD AND TUR RANKFORD PROCEED AND TURN RIGHT TO D TURN RIGHT R103 AND TURN RIGHT TO D TURN RIGHT R103 AND TURN RIGHT TO	ALLEI EED T TO DA N STAI LEFT AND T K FRC O PAL N LEF N LEF N LEF N TO ( JRN F O N3 C 31 T( LEN 3 RIGI	ILL LANGSNEK STREET IN VOLKSRUST, AN PIENAAR STREET AND TURN RIGHT TO R23 NDERTON, PROCEED TILL HANDER STREET TO R23 TO HEILDBERG TURN TO KOC STREET TO R50 TO LEANDRA. PROCEED AND TURN TURN LEFT TO ERMELO ROAD, PROCEED TILL OM THERE TURN RIGHT TO FIRST STREET AND DURTH AVENUE. PROCEED TILL R29 AND JL KRUGER AND TURN LEFT TO MAIN REEF T TO HARPUREVA STREET AND TURN RIGHT RN RIGHT TO LITON ROAD AND TURN RIGHT ROAD, TURN RIGHT TO BIRMINGHAM ROAD COMMISSIONER STREET, TURN LEFT VAN RIGHT TO R23 TO HEILDBERG PROCEED TILL TO WARDEN. FROM WARDEN TURN RIGHT TO OP VERDE TURN RIGHT TO KIRKLAND ROAD AND HT TO NEWCASTLE TERMINUS.
	OSIZWEN INTERSE TILL INTE SCHOOL TURNLEF LEFT TO STATION MAKHAS/ TO(R34)N TOTOP R DEALER, LEFT TO FROM MA LEFT TO STREET PROCEEI TURN RIC DRIVE AN STREET / VOORTRI	II (BOB'S SHOPPING COMPLEX).(A) TURN L CTIONTURN LEFT TO MSOMI, PROCEED AN RESECTION AND TURN RIGHT FIVE STAR S ROAD, PROCEED TILLINTERSECTION AND T TO (R34) NEWCASTLE ROAD.(B) TURN R TOPRANK,PROCEED UNTIL VALLEY CAFE ROAD AND ON THE INTERSECTION TURN ANA INTERSECTION ANDTURN RIGHT,PRO IEWCASTLE ROAD.(C) PROCEED TO OSIZV ANK, PROCEED TILL VALLEY CAFE INTERS PHUMLA MQASHI GENERAL DEALER,MAKI EMPOMPINIAREA AND TURN LEFT TO (R34 ATHUKUSA INTERSECTION WITH (R34) NEV N11 THEN TURNRIGHT TO LADYSMITH RO, TURN RIGHT TO VOORTREKKER AND TO T D FROM MATHUKUSA INTERSECTION WITH GHT TO N11 (NATIONAL ROAD) ANDPROCE	EFT 1 ND TU HOPP TURN IGHT INTEF LEFT CEED VENT SECTIO HASAI ONEV VCAS AD, AI ONEV I (R34 ED TI N AND R KIR	TO KHUZANI SHOPPING COMPLEX ON THE IRN RIGHT TO MAKHANYA ROAD, PROCEED PINGCENTRE, TURN LEFT TO XOLANI HIGH N RIGHT TO EMPOMPINI CENTRE THEN TO LONG HOMES AREA, PROCEED AND TURN RSECTION AND TURN RIGHTTO POLICE TOWARD SIX, ZAMAZAMA, PROCEED TILL O AND TURN LEFT TO EMPOMPINI, TURN LEFT HIGH SCHOOL TURN LEFT AND TURN RIGHT ON, PROCEEDTILL EGAGASINI GENERAL NA GENERAL DEALER PROCEED AND TURN (CASTLE ROAD.TO NEWCASTLE.(A) PROCEED TLEROAD TILL N11 (NATIONAL ROAD)TURN TO LLEN STREET AND TURN LEFT TOKIRKLAND VCASTLE TERMINUS AND RETURN.(B) ) NEWCASTLEROAD TILL INTERSECTION LL THE LEFT OFF-RAMP TO ALBERT WESSEL O TURN RIGHT TOLADYSMITH ROAD,ALLEN KLAND STREET TURN RIGHT TO ETURN ALONG THE RESERVE ROUTE

	transport	
2 A	transport Department:	GAZETTE LGKZNG29-2018-
	Transport	OCT
	Province of KwaZulu-Natal	REGION: ALL
12.3	NEWCASTLE SUBURBS (EMAKHISINI) TO NEWCASTLE	
	NEWCASTLE SUBURBS (EMAKHISINI) ROUTES CONDITIONS LOADED ANYWHERE AT THEIR REQUEST.STARTING POINT TURN LEFT TO VOORTREKKER ROAD AND TURN LEFT TO DRAKENSBERG ROAD INTERSECTION AND TURN RIGHT TO TURN LEFT TO TUGELA DRIVE AND TURN RIGHT TO VON E STREET AND TURN RIGHT TO AMETHYS STREET TURN RIG INTERSECTION TURN TO VICTORIA ROAD, PROCEED TILL I TURN RIGHT TO MURCHISON ON THE SECOND INTERSECT STREET, PROCEED TILL NEWCASTLE TERMINUS.	NEWCASTLE TERMINUS FROM TERMINUS ALLEN STREET, PROCEED UNTIL D DRAKENSBERG ROAD, PROCEED AND CK STREET, TURN LEFT TO AQUA-MARINE GHT TO DRAKENSBERG ROAD, ON THE HARDWICK STREET INTERSECTION AND
12.4	<ul> <li>(A) SEVENTIEN, TEKU, NINE MILES TILL MATHUKUSA INTER INDUSTRIAL, PROCEED WITH ASIPHEPHE ROAD TILL ALBE INTERSECTION TURN RIGHT TO DIESEL STREET AND TURI LEFT TO STEPHENSON STREET, PROCEED TILL INTERSEC PROCEED AND TURN RIGHT TO ALBERT WESSEL DRIVE IN FARADAY STREET AND TURN RIGHT TO INDUSTRIA STREE CEMETERY AND TURN LEFT TO VAN DER BIJLROAD AND T LEFT TO EITHER HARDING STREET OR MURCHISON STREET AND PROCEED TILL NEWCASTLE TERMINUS AND RETURN (B) (I)PROCEED FROM MATHUKUSA INTERSECTION WITH (I ROAD) TURN LEFT TO N11 THEN TURNRIGHT TO LADYSMIT TOKIRKLAND STREET TURN RIGHT TO VOORTREKKER ROA RETURN.</li> <li>(II)PROCEED FROM MATHUKUSA INTERSECTION WITH (R34 TURN RIGHT TO N11 (NATIONAL ROAD) AND PROCEED TILL NEW PROCEED TILL NEWCASTLE TERMINES AND TO STREET TURN RIGHT TO VOORTREKKER ROA RETURN.</li> </ul>	RT WESSEL DRIVE ON THE THIRD N RIGHT TO GUTENBERG ROAD AND TURN TION AND TURN LEFT TO MARCONI DRIVE, ITERSECTION, THEN TURN RIGHT TO T, PROCEED TILL INTERSECTION NEAR URN RIGHT TO HARDWICK STREET TURN ET ON SECOND INTERSECTION TURN RIGHT AND TURN RIGHT TO VOORTREKKER ROAD TO OSIZWENI. R34) NEWCASTLEROAD TILL N11 (NATIONAL ITH ROAD, ALLEN STREET AND TURN LEFT AD AND TO NEWCASTLE TERMINUS AND 4) NEWCASTLE ROAD TILL INTERSECTION L THE LEFT OFF-RAMP TO ALBERT WESSEL
12.5	DRIVE AND PROCEED TO THE THIRD INTERSECTION AND STREET AND TURN LEFT TO EITHER MURCHISON OR KIRK VOORTREKKER ROAD TO NEWCASTLE TERMINUS AND RE NEWCASTLE TO VRYHEID:FROM SIZWE TAXI RANK IN NEW	LAND STREET, TURN RIGHT TO TURN. /CASTLE JOIN VOORTREKKER STREET LEFT
	INTO MURCHISON STREET RIGHT INTO ALLEN STREET CO INTO R23 RIGHT INTO UTRECHT ROAD RIGHT INTO R34 LEI CONTINUE ALONG KERK STREET TO THE STATION TAXI RA SAME ROUTE.TIME TABLE : AS AND WHEN REQUIRED TAR BETWEEN NEWCASTLE AND VRYHEID NO PERSONS WILL I AND NEWCASTLE.	FT AT BLOOD RIVER TO R34 INTO VRYHEID ANK IN VRYHEID AND RETURN OVER THE RIFF : AS PER AGREEMENT RESTRICTION :
12.6	OSIZWENI TO KWAMDAKANE	
	FROM TOP RANK TO MOVE BETWEEN OSIZWENI AND LEKE BRIDGE OF NTENDEKA RIVER. CONTINUE AND MOVE BETW INVERNESS AREA. PROCEED TILL SKRAAM AREA NEAR RA CROSS MBABANE RIVER NEAR SPOOKMILL FARM AND PRO TILL BLACKBANK PRIMARY SCHOOL, FAIRBREEZE PRIMAR PROCEED TILL ANNIEVALE AREA TILL MDAKANE TERMINUS	VEEN MAFAHLAWANE AND (42) OR MLAN STORE AND PROCEED TILL YOU DCEED TILL SPRINGBOKLAAGTE, PROCEED Y SCHOOL AND KILKEEL PRIMARY SCHOOL,
12.7	NEWCASTLE TO VRYHEID	
	FROM SIZWE TAXI RANK IN NEWCASTLE JOIN VOORTREKK STREET RIGHT INTO ALLEN STREET CONTINUE ALONG LAU UTRECHT ROAD RIGHT INTO R34 LEFT AT BLOOD RIVER TO KERK STREET TO THE STATION TAXI RANK IN VRYHEID AN TIME TABLE : AS AND WHEN REQUIRED TARIFF : AS PER AGREEMENT RESTRICTION : BETWEEN NEWCASTLE AND VRYHEID NO F BETWEEN VRYHEID AND NEWCASTLE.	DYSMITH ROAD, LEFT INTO R23 RIGHT INTO O R34 INTO VRYHEID CONTINUE ALONG ID RETURN OVER THE SAME ROUTE.
12.8	FROM OSIZWENI TOWNSHIP ALL UNITS TO MADADENI TOV	VNSHIP ALL SECTIONS AND RETURN.



transport

Transport Province of KwaZulu-Natal



**REGION: ALL** 

12.9 STARTING POINT NEWCASTLE TERMINUS FROM TERMINUS TURN LEFT TO VOORTREKKER STREET AND TURN LEFT TO KIRKLAND STREET AND TURN LEFT TO ALLEN STREET. PROCEED TILL OFF-RAMP AND TURN LEFT TO N11 (NATIONAL ROAD) TO VOLKSRUST (NO PICKING UP OR DROPPING OFF IN VOLKRUST). FROM N11 PROCEED TILL LANGSNEK STREET, VOLKSRUST. PROCEED TILL JOUBERT STREET AND TURN LEFT TO DAN PIENAAR STREET AND TURN RIGHT TO R23 TO STANDERTON (NO PICKING UP OR DROPPING OFF IN STANDERTON). PROCEED TILL BOTHA STREET, STANDERTON. PROCEED TILL HANDEL STREET AND PROCEED TILL LOMBARD STREET AND TURN LEFT TO R23 TO HEIDELBERG (NO PICKING UP OR DROPPING OFF IN HEIDELBERG), R42 PAST NIGEL, R51 TO SPRINGS, PROCEED AND TURN LEFT TO N17 AND TURN LEFT TO R29 TO SPRINGS AND TURN LEFT TO ERMELO ROAD. PROCEED TILL SECOND AVENUE TURN RIGHT TO SPRINGS TAXI RANK (DROP OFF ON FORWARD JOURNEY ONLY). FROM THERE TURN RIGHT TO FIRST STREET AND TURN RIGHT TO SECOND STREET AND TURN LEFT TO FOURTH AVENUE AND PROCEED TILL R29. PROCEED TILL R51 TO BENONI AND TURN RIGHT TO PAUL KRUGER AND TURN LEFT TO MAIN REEF ROAD AND TURN LEFT TO WILSTEARD AVENUE AND TURN LEFT TO HARPUR EVE STREET AND TURN RIGHT TO BENONI STATION TAXI RANK. FROM BENONI STATION TAXI RANK TURN TO LUTON ROAD AND TURN RIGHT TO LIVERPOOL ROAD AND TURNLEFT TO LANCASTER ROAD, TURN RIGHT TO BIRMINGHAM ROAD TURN RIGHT TO LINCOLN STREET TURN LEFT TO COMMISSIONER STREET AND TURN LEFT TO VAN DYK ROAD. TURN RIGHT TO BARRY MARAIS ROAD AND TURN RIGHT TO R23 TO HEIDELBERG, RETURN VIA SAME ROADS AS FORWARD JOURNEY VIA HEIDELBERG, STANDERTON, VOLKSRUST. 12.10 NEWCASTLE SUBURBS (EMAKHISINI) ROUTES CONDITIONS: PASSENGERS ARE LOADED AND OFF-LOADED ANYWHERE AT THEIR REQUEST. STARTING POINT NEWCASTLE TERMINUS FROM TERMINUS TURN LEFT TO VOORTREKKER ROAD AND TURN LEFT TO ALLEN STREET, PROCEED UNTIL DRAKENSBERG ROAD INTERSECTION AND TURN RIGHT TO DRAKENSBERG ROAD, PROCEED AND TURN LEFT TO TUGELA DRIVE AND TURN RIGHT TO VON ECK STREET, TURN LEFT TO AQUA-MARINE STREET AND TURN RIGHT TO AMETHYS STREET TURN RIGHT TO DRAKENSBERG ROAD, ON THE INTERSECTION TURN TO VICTORIA ROAD, PROCEED TILL HARDWICK STREET INTERSECTION AND TURN RIGHT TO MURCHISON ON THE SECOND INTERSECTION TURN RIGHT TO VOORTREKKER STREET, PROCEED TILL NEWCASTLE TERMINUS 12.11 FROM TERMINUS TURN LEFT TO VOORTREKKER STREET AND TURN LEFT TO KIRKLAND STREET AND TURN LEFT TO ALLEN STREET. PROCEED TILL OFF-RAMP AND TURN LEFT TO N11 (NATIONAL ROAD) TO VOLKSRUST (NO PICKING UP OR DROPPING OFF IN VOLKRUST). FROM N11 PROCEED TILL LANGSNEK STREET, VOLKSRUST. PROCEED TILL JOUBERT STREET AND TURN LEFT TO DAN PIENAAR STREET AND TURN RIGHT TO R23 TO STANDERTON (NO PICKING UP OR DROPPING OFF IN STANDERTON). PROCEED TILL BOTHA STREET, STANDERTON. PROCEED TILL HANDEL STREET AND PROCEED TILL LOMBARD STREET AND TURN LEFT TO R23 TO HEIDELBERG (NO PICKING UP OR DROPPING OFF IN HEIDELBERG), R42 PAST NIGEL, R51 TO SPRINGS, PROCEED AND TURN LEFT TO N17 AND TURN LEFT TO R29 TO SPRINGS AND TURN LEFT TO ERMELO ROAD. PROCEED TILL SECOND AVENUE TURN RIGHT TO SPRINGS TAXI RANK (DROP OFF ON FORWARD JOURNEY ONLY). FROM THERE TURN RIGHT TO FIRST STREET AND TURN RIGHT TO SECOND STREET AND TURN LEFT TO FOURTH AVENUE AND PROCEED TILL R29. PROCEED TILL R51 TO BENONI AND TURN RIGHT TO PAUL KRUGER AND TURN LEFT TO MAIN REEF ROAD AND TURN LEFT TO WILSTEARD AVENUE AND TURN LEFT TO HARPUR EVE STREET AND TURN RIGHT TO BENONI STATION TAXI RANK. FROM BENONI STATION TAXI RANK TURN TO LUTON ROAD AND TURN RIGHT TO LIVERPOOL ROAD AND TURN LEFT TO LANCASTER ROAD, TURN RIGHT TO BIRMINGHAM ROAD TURN RIGHT TO LINCOLN STREET TURN LEFT TO COMMISSIONER STREET AND TURN LEFT TO VAN DYK ROAD. TURN RIGHT TO BARRY MARAIS ROAD AND TURN RIGHT TO R23 TO HEIDELBERG, RETURN VIA SAME ROADS AS FORWARD JOURNEY VIA HEIDELBERG, STANDERTON, VOLKSRUST. 12.12 FROM OSIZWENI TAXI RANK TO POINT WITHIN THE PROVINCE OF KZN ONLY. NO PICKING UP OR SETTING DOWN OF PASSENGERS EN ROUTE. 12.13 FROM OSIZWENI TOP RANK P209, ONTO P296 STREET, TURN LEFT INTO MR483, LEFT INTO N11 ROAD, RIGHT INTO ALLEN STREET, INTO KIRKLAND STREET, RIGHT INTO VOORTREKKER STREET, RIGHT TO TERMINUS STREET TAXI RANK NEWCASTLE AND RETURN.



**transport**Department:

Province of KwaZulu-Natal

Transport

GAZETTE

LGKZNG29-2018-OCT REGION: ALL

12.14 FROM SECTION C OSIZWENI (BOB?S SHOPPING COMPLEX).ROUTES"(A) TURN LEFT TO KHUZANI SHOPPING COMPLEX ON THE INTERSECTION TURN LEFT TO MSOMI, PROCEED AND TURN RIGHT TO MAKHANYA ROAD, PROCEED TILL INTERSECTION AND TURN RIGHT TO FIVE STAR SHOPPING CENTRE. TURN LEFT TO XOLANI HIGH SCHOOL ROAD, PROCEED TILL INTERSECTION AND TURN RIGHT TO EMPOMPINI CENTRE THEN TURN LEFT TO (R34) NEWCASTLE ROAD.""(B) TURN RIGHT TO LONG HOMES AREA, PROCEED AND TURN LEFT TO TOP RANK, PROCEED UNTIL VALLEY CAFÉ INTERSECTION AND TURN RIGHT TO POLICE STATION ROAD AND ON THE INTERSECTION TURN LEFT TO WARD SIX, ZAMAZAMA, PROCEED TILL MAKHASANA INTERSECTION AND TURN RIGHT, PROCEED AND TURN LEFT TO EMPOMPINI, TURN LEFT TO (R34) NEWCASTLE ROAD.(C) PROCEED TO OSIZWENI HIGH SCHOOL TURN LEFT AND TURN RIGHT TO TOP RANK, PROCEED TILL VALLEY CAFÉ INTERSECTION, PROCEED TILL EGAGASINI GENERAL DEALER, PHUMLA MQASHI GENERAL DEALER, MAKHASANA GENERAL DEALER, PROCEED AND TURN LEFT TO EMPOMPINI AREA AND TURN LEFT TO (R34) NEWCASTLE ROAD. "TO NEWCASTLE."A) PROCEED FROM MATHUKUSA INTERSECTION WITH (R34) NEWCASTLE ROAD TILL N11 (NATIONAL ROAD) TURN TO LEFT TO N11 THEN TURN RIGHT TO LADÝSMITH ROAD, ALLEN STREET AND TURN LEFT TO KIRKLAND STREET TURN RIGHT TO VOORTREKKER ROAD AND TO NEWCASTLE TERMINUS AND RETURN.""B) PROCEED FROM MATHUKUSA INTERSECTION WITH (R34) NEWCASTLE ROAD TILL INTERSECTION TURN RIGHT TO N11 (NATIONAL ROAD) AND PROCEED TILL THE LEFT OFF-RAMP TO ALBERT WESSEL DRIVE AND PROCEED TO THE THIRD INTERSECTION AND TURN RIGHT TO LADYSMITH ROAD, ALLEN STREET AND TURN LEFT TO EITHER MURCHISON OR KIRKLAND STREET, TURN RIGHT TO VOORTREKKER ROAD TO NEWCASTLE TERMINUS AND RETURN ALONG THE REVERSE ROUTE TO OSIZWENI. 12.15 FROM OSIZWENI TAXI RANK, RIGHT INTO MR483, LEFT R34, RIGHT TO UTRECHT TAXI RANK AND RETURN. 12.16 NEWCASTLE TERMINUS TO SURBURBS (MAKHISHINI). FROM TERMINUS TURN LEFT TO VOORTREKKER ROAD AND TURN LEFT TO KIRKLAND STREET AND PROCEED TILL INTERSECTION AND TURN LEFT TO ALLEN STREET PROCEED TILL DRAKENSBERG ROAD INTERSECTION AND LEFT TO DRAKENSBERG ROAD PROCEED AND TURN LEFT TO TUGELA DRIVE AND TURN RIGHT TO VON ECK STREET, TURN LEFT TO AQUAMARINE STREET AND TURN RIGHT TO AMETHYS AND TURN RIGHT TO DRAKENSBURG ROAD ON THE INTERSECTION TURN TO VICTORIA ROAD PROCEED TILL HARDWICK STREET INTERSECTION A ND TURN RIGHT TO MURCHISION ROAD ON THE SECOND INTERSECTION TURN RIGHT TO VOORTREKKER STREET PROCEED TILL NEWCASTLE TERMINUS AND RETURN.(B). ON DRAKENSBERG INTERSECTION TURN RIGHT TO DRAKENSBERG ROAD AND PROCEED BETWEEN BARRY HERTZOG PARK AND MAJUBA PARK PROCEED TILL NCANDU PARK AND MOVE UNTIL THE END OD DRAKENSBERG ROAD AND RETURN TO TERMINUS. 12.17 (A)OSIZWENI TO KWA MADAKANE TERMINUS. FROM TOP RANK MOVE BETWEEN OSIZWENI AND LEKKERWATER AREA TILL YOU CROSS NTENDEKA RIVER PROCEED TO MOVE BETWEEN MAFAHLAWANE AND KWA MHLABA AREA AND PROCEED TILL SKAAN AREA VIA RAMLAAN STORE TILL YOU CROSS MBABANE RIVER AND PROCEED TO MOVE BETWEEN SPOOKMILL AND SPRINGBOKLAAGTE PROCEED TILL BLACKBANL SCHOOL AREA. FAIRBREEZE EMFUNDWENI AREA PROCEED TILL ANNIEVALE AREA TILL KWA ? MADAKANE TERMINUS AND RETURN TO OSIZWENI.



transport

Department:

Transport Province of KwaZulu-Natal



12.18 OSIZWENI TO MADADENI.

FROM SECTION C OSIZWENI (BOB?S SHOPPING COMPLEX) TURN LEFT TO KHUZANI SHOPPING COMPLEX ON THE INTERSECTIONB TURN LEFT TO MSOMI PROCEED AND TURN RIGHT TO KWA ? MAKHANYA ROAD PROCEED AND TURN RIGHT TO FIVES STAR SHOPPING CENTRE TURN LEFT XOLANI HIGH SCHOOL, PROCEED TILL INTERSECTIO AND TURN RIGHT TO EMPOMPINI CENTRE THEN TURN LEFT TO R34 ROAD TO NEWCASTLE PROCEED STRAIGHT TO SEVENTIEN, THEKU NINE MILES AND PROCEED TILL ON THE INTERSECTION TURN RIGHT TO MADADENI INDUSTERIAL AREA ROAD PROCEED TILL INDUSTRIAL AREA SECTION AND PROCEED BETWEEN SECTION 6 AND INDUSTRIAL AREA PROCEED TILL SECTION 6 AND SECTION 7 INTERSECTION AND TURN LEFT TO SECTION 6 BOUNDARY ROAD BETWEEN SECTION 6 AND SECTION 7 PROCEED VIA MADODA SHOPPING COMPLEX AND TURN LEFT TO AMAZULU HIGH SCHOOL ROAD AND ON THE INTERSECTION TURN RIGHT AND PROCEED TILL MADADENI HOSPITAL AND ZENZELE SHOPPING COMPLEX ON THE INTERSECTION TURN RIGHT AND PROCEED TILL INTERSECTION TURN LEFT TO MADADENI SHOPPING CHECKERS AREA AND PROCEED TILL CLINIC INTERSECTION AND TURN LEFT BETWEEN SECTION 2 AND 3 ROAD TILL INTERSECTION AND TURN LEFT TO MAGISTRATE ROAD AND PROCEED TILL MAGISTRATE AREA AND RETURN TO OSIZWENI(B). ON MADADENI I9NDUSTRIAL AREA INTERSECTION TURN LEFT TO MADADENI BOUNDARY ROAD AND PROCEED TILL MADADENI HOSPITAL INTERSECTION AND TURN RIGHT TO MADADENI HOSPITAL AND PROCEED TILL ZENZELE COMPLEX INTERSECTION AND PROCEED TILL INTERSECTION AND TURN LEFT TO CHECKERS ROAD AND PROCEED TILL CLINIC INTERSECTION AND TURN LEFT BETWEEN SECTION 2 AND 3 ROAD TILL INTERSECTION AND TURN LEFT TO MAGISTRATE AREA AND RETURN TO OSIZWENI.(C). AT THEKU INTERSECTION TURN RIGHT TO BLAAWBOSCH AREA AND PROEED BETWEEN BLAAWBOSCH AND SECTION 7 ROAD ON THE INTERSECTION TURN LEFT TO SECTION 7 ROAD PROCEED TILL SECTION 6 AND SEVEN INTERSECTION ON AND TURN RIGHT TO BOUNDARY ROAD PROCEED VIA MADODA SHOPPING COMPLEX AND TURN LEFT TO AMA-ZULU HIGH SCHOOL ROAD AND ON INTERSECTION TURN RIGHT TILL INTERSECTION TURN RIGHT AND PROCEED AND TURN LEFT TO CHECKERS ROAD AND PROCEED TILL CLINIC INTERSECTION AND TURN LEFT BETWEEN SECTION 2 AND 3 ROAD PROCEED TILL INTERSECTION AND TURN LEFT TO MAGISTRATE ROAD PROCEED TILL MAGISTRATE AREA AND RETURN TO OSIZWENI. OSIZWENI TO KWA MHLABA. 12.19 FROM OSIZWENI SHOPPING COMPLEX (SCORE AND SHOPRITE STORE) TURN LEFT TO POLICE STATION AND PROCEED TILL VALLEY CAFÉ INTERSECTION AND TUN TO TOP RANK AND PROCEED AND TURN RIGHT AND MOVE BETWEEN LONGHOMES TO OSIZWENI HIGH SCHOOL PROCEED BETWEEN SECTION E AND D PROCEED VIA CJB SHOPPING COMPLEX PROCEED AND TURN RIGHT TO FULATHELA AREA PROCEED VIA INVERNESS PRIMARY SCHOOL, PROCEED BETWEEN FULATHELA VIA

KWA ? MHLABA ROAD AND PROCEED TILL KWA ? MHLABA AREA AND RETURN TO OSIZWENI.

		<b>transport</b> Department: Transport Province of KwaZulu-Natal		GAZETTE LGKZNG29-2018- OCT REGION: ALL
1)	Application N	lumber: APP0099783	2)	Gazette Number: LGKZNG29-2018-OCT
3)	Applicant: TE ID NO. 90071 Association:		4)	Applicant Address: BOX 212 ULUNDI 3838
5)	Existing Lice ID NO. NOT A	nce Holder: NOT APPLICABLE PPLICABLE	6)	Existing Licence Holder Address: NOT APPLICABLE
7)	Type of appli	cation: NEW OPERATING LICENCE	8)	Operating Licence Number: NOTAVAILABLE
9) 11)	Vehicle Type Region: ZULU		10)	1 X 22 (SEATED) + 0 (STANDING)
12.1	PICK UP F TO MAKH MBHOSHO PRINCE M TURN LEF STREET A AND PICK KIDS THE KIDS AND STREET T INDEPENI AND CRO DROP OF	XIDS THERE THEN GO TO INGWENGWE OSINI AREA TO PICK UP 3 KIDS AND TH DNGWENI AREA TO PICK UP 10 KIDS TH IANGOSUTHU STREET AND TURN RIGH T AND GO STRAIGHT UNTIL I REACH M ND DROP ALL STUDENTS, I THEN GO T UP 5 KIDS AT ESIKEBHENI STREET AN N DRIVE TO EMBELEBELENI STREET AN THEN DRIVE BACK TO EMBELEBELENI THEN TURN RIGHT AT ISIPHEZI CRESCE DENT SCHOOL TO DROP OFF 2 KIDS TH SS THE ROBOT UNTIL I REACH KING ZW	CRESCE EN I DRI IEN DRIV T UNTIL BHASOE O B-NOF D DRIVE O DRIVE STREET IEN DRIV VELITHIN RS AT T	/E TO KING DINIZULU R34 UNTIL I REACH I REACH MAGUDWINI POLICE STATION THEN 3HENI PRIMARY SCHOOL AT CHIEF E.T XOLO RTH USING PRINCE MANGOSUTHU STREET TO UGIBABANYA CRESCENT TO PICK UP 7 V LEFT TO UFASIMBA STREET TO PICK UP 3 I AND TURN LEFT AT KING BHEKUZULU PICK UP 2 KIDS AND THEN DRIVE TO /E BACK TO PRINCE MANGOSUTHU STREET VI STREET AND DRIVE TO DABULAMANZI TO HE GATE AND THEN I USE THE SAME ROUTE

		<b>transport</b> Department: Transport Province of KwaZulu-Natal		GAZETTE LGKZNG29-2018- OCT REGION: ALL	
1)	Application N	Number: APP0099775	2)	Gazette Number: LGKZNG29-2018-OCT	
3)	Applicant: SI ID NO. 84080 Association:		4)	Applicant Address: PO BOX 45 ULUNDI 3838	
5)	Existing Lice ID NO. NOT A	nce Holder: NOT APPLICABLE APPLICABLE	6)	Existing Licence Holder Address: NOT APPLICABLE	
7)	Type of appli	cation: NEW OPERATING LICENCE	8)	Operating Licence Number: NOTAVAILABLE	
9)	Vehicle Type	: OTHER	10)	1 X 0 (SEATED)	
11)	Region: ZUL	JLAND			
12.1					

		<b>transport</b> Department: Transport Province of KwaZulu-Natal		GAZETTE LGKZNG29-2018- OCT REGION: ALL
1)	Application N	Number: APP0099772	2)	Gazette Number: LGKZNG29-2018-OCT
3)	Applicant: Pl ID NO. 57012 Association:		4)	Applicant Address: BOX 258 ULUNDI 3838
5)	Existing Lice ID NO. NOT A	nce Holder: NOT APPLICABLE APPLICABLE	6)	Existing Licence Holder Address: NOT APPLICABLE
7)	Type of appli	cation: NEW OPERATING LICENCE	8)	Operating Licence Number: NOTAVAILABLE
9)	Vehicle Type	: OTHER	10)	1 X 0 (SEATED)
11)	Region: ZUL	JLAND		
12.1	AND DRIV PROCEED UPHONDO COLLECT AT MASIB	TO SECTION C996 MBOKODEBOMV TO NABAMBA STREET AND COLLEC DLWENDLOVU CRESCENT TO COLLE AT B39 UFASIMBA CRESCENT AND D	U STREET T, DRIVE T CT THE N RIVE TO T	ST STUDENT AT D1117 USUTHU CRESCENT TO PICK UP TO C1006 SAME STREET I O MAVALANE STREET TO COLLECT AND TO EXT PICK UP POINT UNIT B NORTH TO HE MAIN ROAD R66 NONGOMA TO SECTION A SAME ROUTE IN THE AFTERNOON WHEN
	R66 BACH XOLO STI UNIT D NS AT D1269	( TO UNIT C AGAIN TO COLLECT AT C REET TO KING ZWELITHINI STREET TO SIKAYENDLU HIGH SCHOOL TO DROP	1323 NOBA D CIJIMPI ( OFF THEI PROCEED	TOP AND DRIVE BACK TO THE MAIN ROAD MBNA STREET AND STHULI ZULU AT CHIEF CRESCENT TO COLLECT AND DRIVE BACK TO R STUDENT AND COLLECT OWAMI NCANANE TO MAHLABATHINI HIGH SCHOOL AS A DROP SERVE.

		<b>transport</b> Department: Transport Province of KwaZulu-Natal		GAZETTE LGKZNG29-2018- OCT REGION: ALL
1)	Application I	lumber: APP0099770	2)	Gazette Number: LGKZNG29-2018-OCT
3)	Applicant: SI ID NO. 84080 Association:		4)	Applicant Address: PO BOX 45 ULUNDI 3838
5)	Existing Lice ID NO. NOT A	nce Holder: NOT APPLICABLE APPLICABLE	6)	Existing Licence Holder Address: NOT APPLICABLE
7)	Type of appl	cation: NEW OPERATING LICENCE	8)	Operating Licence Number: NOTAVAILABLE
9)	Vehicle Type	: OTHER	10)	1 X 0 (SEATED)
11)	Region: ZUL	JLAND		
12.	ROAD PIC MOUNTAI TO KING SCHOOL OFF MBH JOIN KING	K UP THEN PROCEED TO KWA XULU AN N AND PICK UP AT QHIBUKHOWE AND JC ZWELITHINI STREET AND AT C SECTION TO DROP OFF PROCEED TO KING ZWELI ASOBHENI PRIMARY AND GO BACK TO K	ND PRO DIN R60 TAKE T THINI T ING ZV LEY KI	TAKE KING SOLOMON STREET GO STRAIGHT HEM TO PRINCE DABULAMANZI PRIMARY URN TO CHIEF E.T XOLO ROAD AND DROP VELITHINI TURN TO KING SOLOMON STREET DS EDUCATION CENTRE TO DROP OFF ALL

		<b>transport</b> Department: Transport <b>Province of KwaZulu-Natal</b>		GAZETTE LGKZNG29-2018- OCT REGION: ALL	
1)	Application N	Number: APP0099789	2)	Gazette Number: LGKZNG29-2018-OCT	
3)	Applicant: B. ID NO. 55081 Association:		4)	Applicant Address: BOX 118 MAHLABATHINI 3865	
5)	Existing Lice ID NO. NOT A	ence Holder: NOT APPLICABLE APPLICABLE	6)	Existing Licence Holder Address: NOT APPLICABLE	
7)	Type of appli	ication: NEW OPERATING LICENCE	8)	Operating Licence Number: NOTAVAILABLE	
9)	Vehicle Type	: OTHER	10)	1 X 0 (SEATED)	
11)	Region: ZUL	ULAND			
12.1	<ul> <li>12.1 FROM EMAQELENI AREA PICK UP LEARNERS THEN PROCEED TO KWAVEZUNYAWO PICK UP AND AT EDIKAMA PICK UP AND TURN TO DR PHAHLELA MBILANE SCHOOL TO DROP OFF LEARNERS AND PROCEED TO NSIKAYENDLU TO DROP OFF 2 LEARNERS THEN PROCEED TO MBILANE HIGH SCHOOL TO DROP OFF CHILD THEN PROCEED TO PRINCE DABULAMANZI HIGH SCHOOL TO DROP OFF ONE CHILD AND ONE CHILD TO MBHASOBHENI PRIMARY SCHOOL AND PROCEED TO ULUNDI INDEPENDENT SCHOOL, ONDINI HIGH SCHOOL TO DROP 3 CHILDREN THEN USE THE SAME ROUTE AFTERNOON WHEN GOING BACK HOME.</li> </ul>				

	<b>transport</b> Department:         Transport         Province of KwaZulu-Natal		GAZETTE LGKZNG29-2018- OCT REGION: ALL	
1)	Application Number: APP0099790	2)	Gazette Number: LGKZNG29-2018-OCT	
3)	Applicant: MR MSIMANGO ID NO. 5903145762084 Association: NOT AVAILABLE	4)	Applicant Address: BOX 508 MAHLABATHINI 3865	
5)	Existing Licence Holder: NOT APPLICABLE ID NO. NOT APPLICABLE	6)	Existing Licence Holder Address: NOT APPLICABLE	
7)	Type of application: NEW OPERATING LICENCE	8)	Operating Licence Number: NOTAVAILABLE	
9)	Vehicle Type: OTHER	10)	1 X 0 (SEATED)	
11)	Region: ZULULAND			
12.1				

		<b>transport</b> Department: Transport Province of KwaZulu-Natal		GAZETTE LGKZNG29-2018- OCT REGION: ALL	
1)	Application N	Number: APP0100096	2)	Gazette Number: LGKZNG29-2018-OCT	
3)	Applicant: B ID NO. 49062 Association:		4)	Applicant Address: P.O.BOX 2077 PIETERMARITZBURG KWA-ZULU NATAL 3200	
5)	Existing Lice ID NO. NOT A	nce Holder: NOT APPLICABLE APPLICABLE	6)	Existing Licence Holder Address: NOT APPLICABLE	
7)	Type of appli	cation: ADD AUTHORISATIONS/ROUTES	8)	<b>Operating Licence Number:</b> LGKZN1303000742	
9)	Vehicle Type	: MINIBUS	10)	1 X 15 (SEATED) + 0 (STANDING)	
11)	Region: DUR	BAN CENTRAL			
12.1	Region: DURBAN CENTRAL         1       FROM APPROVED TAXI RANK NO 22 IN ALICE STREET(JOHANNES NKOSI), LEFT TO MASABALALA YENGWA STEET, CROSS ARGYLE ROAD AND JOIN M4, RIGHT TO N2 PROCEED UNTIL REACHING DOKODWENI PLAZA OFFRAMP AND JOIN R34, PASS GINGINDLOVU, PASS ESHOWE, PASS MELMOTH, PASS GLUCKSTAD, BEFORE VRYHEID TURN LEFT TO R33, PASS PAULPIETERSBURG, PASS PIET RETIEF,PASS AMSTERDAM, RIGHT TO N17, LEFT TO R541, PASS BADPLAAS, RIGHT TO R3G, LEFT TO R40, RIGHT TO OLD PRETORIA ROAD, PROCEED UNTIL REACHING NELSPRUIT TAXI RANK AND RETURN ON THE SAME ROUTE TO DURBAN.				

	transport Department: Transport Province of KwaZulu-Natal		GAZETTE LGKZNG29-2018- OCT REGION: ALL
Application N	Jumber: APP0101337	2)	Gazette Number: LGKZNG29-2018-OCT
ID NO. 82110	75326087	4)	Applicant Address: P O BOX 2007 ULUNDI 3838
		6)	Existing Licence Holder Address: NOT APPLICABLE
Type of appli	cation: NEW OPERATING LICENCE	8)	Operating Licence Number: NOTAVAILABLE
Vehicle Type	: METERED TAXI	10)	1 X 0-8 (SEATED) + 0 (STANDING)
Region: ZULL	JLAND		
		ION POINTS	WITHIN A FIFTY (50) KILOMETERS RADIUS
	Applicant: VI ID NO. 82110 Association: Existing Lice ID NO. NOT A Type of appli Vehicle Type Region: ZULU	Department: Transport Province of KwaZulu-Natal         Application Number: APP0101337         Applicant: VL BUTHELEZI ID NO. 8211075326087         Association: NOT AVAILABLE         Existing Licence Holder: NOT APPLICABLE ID NO. NOT APPLICABLE         Type of application: NEW OPERATING LICENCE         Vehicle Type: METERED TAXI Region: ZULULAND	Department: Transport         Province of KwaZulu-Natal         Application Number: APP0101337       2)         Applicant: VL BUTHELEZI       4)         ID NO. 8211075326087       4)         Association: NOT AVAILABLE       6)         Existing Licence Holder: NOT APPLICABLE       6)         ID NO. NOT APPLICABLE       8)         Yupe of application: NEW OPERATING LICENCE       8)         Vehicle Type: METERED TAXI       10)         Region: ZULULAND       FROM ULUNDI PLAZA TO VARIOUS DESTINATION POINTS

		<b>transport</b> Department: Transport <b>Province of KwaZulu-Natal</b>		GAZETTE LGKZNG29-2018- OCT REGION: ALL
1)	Application N	Number: APP0101545	2)	Gazette Number: LGKZNG29-2018-OCT
3)	Applicant: S ID NO. 73041 Association:		4)	Applicant Address: P.O BOX 9861 VRYHEID 3100
5)	Existing Lice ID NO. NOT A	nce Holder: NOT APPLICABLE APPLICABLE	6)	Existing Licence Holder Address: NOT APPLICABLE
7)	Type of appli	ication: NEW OPERATING LICENCE	8)	Operating Licence Number: NOTAVAILABLE
9)	Vehicle Type	: OTHER	10)	1 X 0 (SEATED)
11)	Region: UTH	UKELA		
12.1	HLOBANE ROAD AT NUMBER PROCEEL CHILDREI CHILDREI HLABANE AMAKHW STREET LANDROS AT NARDI	E ROAD. PROCEED WITH HLOBANE ROAD. ABOUT 20 M TURN LEFT AGAIN TO JOI 3507 PICK UP ONE CHILD, PROCEED TO TO HOUSE NUMBER 3788 PICK UP ON N AND THEN GO TO BHEKUZULU AT HO N AND THEN JOIN HLABANGANE STREE ROAD TURN ON STRECHT CRESENT F ATHA SCHOOL PROCEED TO LAKESIDE TO TOWN, TURN TO BOEREN STREET A ST STREET AND TURN LEFT TO JOIN UT	AD ABOU N SASKO O HOUSE IE KID, PF DUSE NUM ET TO DR ROAD TO SCHOO AND DROI IRECHT S TH UTREC SING THE	OP OFF AT AMAKHWATHA SCHOOL, FROM DROP OFF AT AMAKHWATHA SCHOOL, FROM L AND DROP OFF FROM LAKESIDE JOIN EAST P OFF AT NARDINI SCHOOL, TURN RIGHT ON STREET PASS HIGH STREET AND DROP OFF CHT TO DROP OFF AT RISING SUN ACADEMY. SAME ROUTE DROP OFF TO FETCH

		<b>transport</b> Department: Transport <b>Province of KwaZulu-Natal</b>		GAZETTE LGKZNG29-2018- OCT REGION: ALL
1)	Application N	lumber: APP0102026	2)	Gazette Number: LGKZNG29-2018-OCT
3)	Applicant: BF ID NO. 80122 Association:		4)	Applicant Address: PO BOX 24 SHELLY BEACH 4265
5)	Existing Lice ID NO. NOT A	nce Holder: NOT APPLICABLE PPLICABLE	6)	Existing Licence Holder Address: NOT APPLICABLE
7)	Type of appli	cation: NEW OPERATING LICENCE	8)	Operating Licence Number: NOTAVAILABLE
9)	Vehicle Type	OTHER	10)	1 X 15 (SEATED) + 0 (STANDING)
11)	Region: UGU	-OGWINI		
12.1	SIYAMTHA OF RESID CRECHE I MQOBI DL HOLLYNE ROAD OF ROBOT TI SCHOOL A WATTLE I JOIN N2 T MARBURG DRIVE TU AMANDA A THEN BY	ENT AT MSIKABA NEAR SHAYAMOYA STO DRIVER OF THE TAXI PICK UP AMANDA Z AMINI, ATHITHA NZAMA AND SIPHELELE SS UNION CHURCH AND LAST KID IS SIY MSIKABA AND JOIN P55 NEAR TURN TO JRN LEFT TO JOIN N2 TO DROP OFF CAT AND TAKE N2 TO MERLEWOOD ROBOT T DRIVE AND TURN PINE STREET STRAIGH URN TO JOIN ILLOVO MILL ROAD TO DRO S PRIMARY SCHOOL AND TURN RIGHT JO RN TO ADREASON ROAD TO DROP OFF AND ASANDA TO PORTSHEPSTONE PRIM	HE DA ORE TO ULU, N NZAM ETHEM IZOTSI HARIN URN LI T TO M DP OFF DIN PR SIYAM MARY S NTIL 14	NCA AND LUYANDA MZOBE FROM MY PLACE O PORT SHEPSTONE AND NEAR VULINQONDO HLONIPHO DLAMINI, BANDILE MAPHUMULO, A, CATHARINE MHLAWULI, SWELIHLE NEAR IBA NEAR MSIKABA STORE USING GRAVEL HA ROBOT JOIN P200 ROAD AT MARBURG E, SWELIHLE AND LUYANDA TO HLANGANANI EFT JOIN PALM ROAD TURN AND TAKE IERTEWOOD DROP OFF MQOBI AND BACK SIYETHEMBA, SIPHELELE, ATHITHA TO OTEA ROAD TOWARDS NELSON MANDELA THANDA, ANELISWA, SIPHOSETHU, ASIPHE, CHOOL FINISH BY 07:30 IH20 TO ALL ABOVE SCHOOLS AND DROP

			<b>transport</b> Department: Transport Province of KwaZulu-Natal		GAZETTE LGKZNG29-2018- OCT REGION: ALL	
		-	lumber: APP0102042	2)	Gazette Number: LGKZNG29-2018-OCT	
	ID I	plicant: DS NO. 560824 sociation:		4)	Applicant Address: 55 CLEGDALE GARDENS BRIADALE, NEWLANDS WEST DURBAN 4052	
5)	Exi ID	sting Lice NO. NOT A	nce Holder: NOT APPLICABLE PPLICABLE	6)	Existing Licence Holder Address: NOT APPLICABLE	
7)	Ту	be of appli	cation: ADD AUTHORISATIONS/ROUTES	8)	Operating Licence Number: LGKZN1403000866	
9)	Vel	hicle Type	: MINIBUS	10)	1 X 15 (SEATED) + 0 (STANDING)	
11)	Re	gion: GRE	ATER NORTH			
12.1		NEWLAND	DS WEST TO PINETOWN			
	FROM NEWLANDS WEST TAXI RANK IN NEWLANDS WEST, DRIVE LEFT TO CASTLE HILL DRIVE PICK UP PASSENGERS, RIGHT TO 1022507 PICK UP PASSENGERS, LEFT TO 108296 PICK UP PASSENGERS, LEFT TO 1022507 PICK UP PASSENGERS, INTO BRIARDALE DRIVE PICK UP PASSENGERS, RIGHT TO INANDA ROAD, INTO M19, LEFT TO BEVISS ROAD, RIGHT TO JOSIAH GUMEDE LEFT TO STANFIELD ROAD INTO SANFIELD TAXI RANK AND RETURN ON THE SAME ROUTE				, LEFT TO 108296 PICK UP PASSENGERS, E DRIVE PICK UP PASSENGERS, RIGHT TO TO JOSIAH GUMEDE LEFT TO STANFIELD	
12.2	NEWLANDS WEST TO UMHLANGA ROCKS FROM NEWLANDS WEST TAXI RANK IN NEWLANDS WEST DRIVE LEFT TO CASTLE HILL DRIVE PICK UF PASSENGERS, RIGHT TO 1022507 PICK UP PASSENGERS, LEFT TO 108296 LEFT TO BRIARDALE DRIVE PICK UP PASSENGERS, RIGHT TO INANDA ROAD, INTO N2 OFF-RAMP AND TURN RIGHT TO M41 OFF- RAMP TO GATEWAY MALL SET DOWN PASSENGERS BACK TO THE MAIN ROAD INTO PALM BOULEVARD, LEFT TO M12, LEFT TO LAGOON DRIVE, INTO TANAGER WAY TAXI RANK AND RETURN O THE SAME ROUTE.				, LEFT TO 108296 LEFT TO BRIARDALE DRIVE 2 OFF-RAMP AND TURN RIGHT TO M41 OFF- K TO THE MAIN ROAD INTO PALM	
12.3		NEWLAND	DS WEST TO BESTER			
		PASSENG PICK UP F AND TURN	PASSENGERS, RIGHT TO INANADA ROAD 1	GERS	DRIVE TO CASTLE HILL DRIVE PICK UP , LEFT TO 108296 LEFT TO BRIARDALE DRIVE 5 (CURNICK NDLOVU HIGHWAY), OFF-RAMP TOLQOLA ROAD, LEFT TO BRIDGE CITY TAXI	
12.4		NEWLANDS WEST TO KWA MASHU				
		FROM NEWLANDS WEST TO INVENTION FROM NEWLANDS WEST TAXI RANK IN NEWLANDS WEST DRIVE LEFT TO CASTLE HILL DRIVE PICK UP PASSENGERS, RIGHT TO 1022507 PICK UP PASSENGERS, LEFT TO 108296 LEFT TO BRIARDALE DRIVE, LEFT TO INANDA ROAD, INTO MALANDELA ROAD, RIGHT TO KWA MASHU TAXI RANK AND RETURN THE SAME ROUTE.				

2			<b>transport</b> Department: Transport <b>Province of KwaZulu-Natal</b>		GAZETTE LGKZNG29-2018- OCT REGION: ALL
1)	Ар	plication N	Number: APP0102045	2)	Gazette Number: LGKZNG29-2018-OCT
3)	IJр	plicant: DS NO. 56082 sociation:		4)	Applicant Address: 55 CLEGDALE GARDENS BRIADALE, NEWLANDS WEST DURBAN 4052
5)			ence Holder: NOT APPLICABLE APPLICABLE	6)	Existing Licence Holder Address: NOT APPLICABLE
7)	Ту	pe of appli	ication: ADD AUTHORISATIONS/ROUTES	8)	<b>Operating Licence Number:</b> LGKZN1403000883
9)	Ve	hicle Type	: MINIBUS	10)	1 X 13 (SEATED) + 0 (STANDING)
11)	Re	gion: GRE	ATER NORTH		
12.1		NEWLAND	DS WEST TO PINETOWN		
	FROM NEWLANDS WEST TAXI RANK IN NEWLANDS WEST, DRIVE LEFT TO CASTLE HILL DRIVE PICK UP PASSENGERS, RIGHT TO 1022507 PICK UP PASSENGERS, LEFT TO 108296 PICK UP PASSENGERS, LEFT TO 1022507 PICK UP PASSENGERS, INTO BRIARDALE DRIVE PICK UP PASSENGERS, RIGHT TO INANDA ROAD, INTO M19, LEFT TO BEVISS ROAD, RIGHT TO JOSIAH GUMEDE LEFT TO STANFIELD ROAD INTO SANFIELD TAXI RANK AND RETURN ON THE SAME ROUTE				
12.2	2	NEWLAN	DS WEST TO UMHLANGA ROCKS		
	FROM NEWLANDS WEST TAXI RANK IN NEWLANDS WEST DRIVE LEFT TO CASTLE HILL DRIVE PICK U PASSENGERS, RIGHT TO 1022507 PICK UP PASSENGERS, LEFT TO 108296 LEFT TO BRIARDALE DRIV PICK UP PASSENGERS, RIGHT TO INANDA ROAD, INTO N2 OFF-RAMP AND TURN RIGHT TO M41 OFF- RAMP TO GATEWAY MALL SET DOWN PASSENGERS BACK TO THE MAIN ROAD INTO PALM BOULEVARD, LEFT TO M12, LEFT TO LAGOON DRIVE, INTO TANAGER WAY TAXI RANK AND RETURN THE SAME ROUTE.				S, LEFT TO 108296 LEFT TO BRIARDALE DRIVE 2 OFF-RAMP AND TURN RIGHT TO M41 OFF- CK TO THE MAIN ROAD INTO PALM
12.3	;	NEWLAND	DS WEST TO BESTER		
	FROM NEWLANDS WEST TAXI RANK IN NEWLANDS WEST DRIVE TO CASTLE HILL DRIVE PICK UP PASSENGERS, RIGHT TO 1022507 PICK UP PASSENGERS, LEFT TO 108296 LEFT TO BRIARDALE DRIVE PICK UP PASSENGERS, RIGHT TO INANADA ROAD TO M25 (CURNICK NDLOVU HIGHWAY), OFF-RAMP AND TURN LEFT TO BRIDGE CITY BOULEVARD, RIGHT TO TOLQOLA ROAD, LEFT TO BRIDGE CITY TAXI RANK AND RETURN ON THE SAME ROUTE.				
12.4	ŀ	NEWLAND	DS WEST TO KWA MASHU		
	FROM NEWLANDS WEST TO KWA MASHO FROM NEWLANDS WEST TAXI RANK IN NEWLANDS WEST DRIVE LEFT TO CASTLE HILL DRIVE PICK UP PASSENGERS, RIGHT TO 1022507 PICK UP PASSENGERS, LEFT TO 108296 LEFT TO BRIARDALE DRIVE, LEFT TO INANDA ROAD, INTO MALANDELA ROAD, RIGHT TO KWA MASHU TAXI RANK AND RETURN THE SAME ROUTE.				

		<b>transport</b> Department: Transport <b>Province of KwaZulu-Natal</b>		GAZETTE LGKZNG29-2018- OCT REGION: ALL	
1)	Application I	Number: APP0102887	2)	Gazette Number: LGKZNG29-2018-OCT	
3)	Applicant: F ID NO. 67103 Association:		4)	Applicant Address: 18 GLOBE RD SCOTTSVILLE PIETERMARITZBURG 3201	
5)	Existing Lice ID NO. NOT	ence Holder: NOT APPLICABLE APPLICABLE	6)	Existing Licence Holder Address: NOT APPLICABLE	
7)	Type of appl	ication: NEW OPERATING LICENCE	8)	Operating Licence Number: 1293437	
9)	Vehicle Type	: OTHER	10)	1 X 13 (SEATED) + 0 (STANDING)	
11)	Region: UMC	GUNGUNDLOVU			
12.1	1 CHARTER SERVICES AND THIER PERSONAL EFFECTS: FROM NO.38 WHITE ROAD,SCOTTSVILLE PIETERMARITZBURG FROM WHERE THE VEHICLE WILL BE DISPATCHED TO A PRE ARRANGED PICK UP POINTS WITHI THE MUNICIPAL AREA OF PIETERMARITZBURG AND FROM SUCH POINTS TO POINTS WITHIN THE REPUBLIC OF SOUTH AFRICA AND RETURN.				

		transport Department:		GAZETTE
2		Transport		LGKZNG29-2018- OCT
	ALL BULKING SALVE	Province of KwaZulu-Natal		REGION: ALL
1)	Application I	Number: APP0103166	2)	Gazette Number: LGKZNG29-2018-OCT
3)	ID NO. 2000/	CHIPPAS BUS SERVICE 072998/23 NOT AVAILABLE	4)	Applicant Address: P.O BOX 91 DANHAUSER
				3080
5)		nce Holder: G H DESAI T/A CHIPPAS BUS H DESAI T/A CHIPPAS BUS SERVICE 45073086	6)	<b>Existing Licence Holder Address:</b> P.O BOX 91 DANHAUSER
				3080
7)	Type of appl CONVERSIO	ication: NORMAL TRANSFER AND N	8)	Operating Licence Number: 253503
9)	Vehicle Type	: BUS	10)	1 X 65 (SEATED) + 32 (STANDING)
11)	Region: UTH	UKELA		
12.1	AS PER A	NNEXTURE FOR CHIPPASVARIOUS ROUT	ES	

	<b>transport</b> Department:         Transport         Province of KwaZulu-Natal		GAZETTE LGKZNG29-2018- OCT REGION: ALL
1)	Application Number: APP0101540	2)	Gazette Number: LGKZNG29-2018-OCT
3)	Applicant: MP MASONDO ID NO. 6805215513082 Association: NOT AVAILABLE	4)	<b>Applicant Address:</b> P.O BOX 1497 VRYHEID
			3100
5)	Existing Licence Holder: NOT APPLICABLE ID NO. NOT APPLICABLE	6)	Existing Licence Holder Address: NOT APPLICABLE
7)	Type of application: NEW OPERATING LICEN		Operating Licence Number: NOTAVAILABLE
9)	Vehicle Type: OTHER	10)	1 X 0 (SEATED)
11)	Region: UTHUKELA		
12.1	PASS LANCASTER HILL PICK UP PROCEE STREET, AT 6:15 JOIN EAST STREET PRO PICK UP PROCEED TO VRYHEID PUBLIC HLOBANE STREET AT 5:50 PROCEED TO	ED TO VRYHEID DCEED TO KFC F PRIMARY SCHO NKAMBULE TO I	D NKAMBULE TO PICK UP A CHILD AT 6:05 TO DROP OFF AT JOYLAND CRECHE UTRECHT PICK UP AT 6:25 PROCEED TO KWATAS TO OL AT 6:35 PROCEED TO MORNING SUN AT PICK UP, AT 7:10 PROCEED TO MISTY RIDGE TO PICK UP, AT 7:35 GO BACK TO MISTY
		PICK UP AT 1:30 LE GO BACK TO	OL, AT 1:15 PROCEED TO JOYLAND CRECHE PROCEED TO MISTY RIDGE TO PICK UP, AT MISTY RIDGE TO PICK UP AT 2:30 GO TO

		transport			GAZETTE
9		Department: Transport			LGKZNG29-2018- OCT
	SAUSUKANE SUM	Province of KwaZulu-Natal			REGION: ALL
1)	Application I	Number: APP0095769	2)	Gazette Number: LGk	ZNG29-2018-OCT
3)	Applicant: M ID NO. 65101 Association: STREET)		4)	Applicant Address: P.O BOX 13674 KWANDENGEZI KWAZULU-NATAL KWA-ZULU NATAL 3607	
5)	Existing Lice ID NO. NOT /	ence Holder: NOT APPLICABLE APPLICABLE	6)	Existing Licence Hold NOT APPLICABLE	der Address:
7)	Type of appl	ication: NEW OPERATING LICENCE	8)	Operating Licence Nu	umber: NOTAVAILABLE
9)	Vehicle Type	: MINIBUS	10)	1 X 22 (SEATED) + 0 (	(STANDING)
11)	Region: DUR	RBAN WEST			
12.1	PINETOW	/N TO DURBAN.			
	INTO CRO ROAD, EN BECOMES INTO WAI COMMER	NK ROAD TAXI RANK IN PINETOWN, LEFT IN DMPTON STREET, LEFT INTO UNDERWOOI NTABENI ROAD AND CARVELL ROAD TO MA S SARNIA ROAD INTO UMBILO (R102), RIGH RWICK AVENUE, RIGHT INTO ALICE STREE CIAL ROAD. LEFT INTO ALIWAL STREET, L LEFT INTO MARKET ROAD AND PROCEED	D ROA AIN RO IT INT T, RIO EFT IN	D ALONG BARTLETT F DAD (M5) AND PROCE O BEREA ROAD, INTO OHT INTO SOLDIERS W ITO ORDNANCE ROAL	ROAD, STAPPLETON ED ALONG M5 WHICH LANCERS ROAD, LEFT VAY, LEFT INTO D, INTO LEOPOLD
	RETURN.				
	FREEWA TO ROSS UNDERW	A RANK 95 IN MARKET ROAD, LEFT INTO M Y, TAKE OFF RAMP RIGHT INTO M7 (EDWIN BURGH TAXI RANK 95 AND RETURN ALON OOD ROAD, LEFT INTO OLD MAIN ROAD, L LEFT INTO LINK ROAD AND PROCEED TO	I SWA G SAF EFT II	LES DRIVE), RIGHT IN RNIA ROAD (M5) WHICI NTO MOODIE STREET,	TÓ SARNIA ROAD (M5) H BECOMES MAIN ROAD, RIGHT INTO HILL
	ALTERNA	TIVE.			
	BETWEE	M RANK 95 IN MARKET ROAD FOLLOW THE N SARNIA AND STELLA ROAD THEN PROCE N WITH SARNIA ROAD AND PROCEED TO L	EED LI	EFT INTO AND ALONG	STELLA ROAD UNTIL ITS
12.2	PINETOW	/N TO DURBAN MARKET.			
	ROAD (M DURBAN LEFT OFF DUTCH R UP PASS RETURN ALONG M	A HILL STREET TAXI RANK, INTO HILL STRE 31) AN PROCEED TO JOIN INTO M13 AND P PROCEED LEFT TO BRICK FIELD ROAD TC THE N3 AT TOLLGATE TO DROP OFF ONL OAD, TURN RIGHT INTO MARKET ROAD AN ENGERS. TO N3 AND PROCEED ALONG BEREA ROA 113 INTO OLD MAIN ROAD (M31)AND TURN	PROCE DRO Y. RE ND PR D SOL	EED TO JOIN N3 TO DU P OFF ONLY AND RET TURN ONTO N3 AND F OCEED TO RANK 122 JTH TO JAN SMUTS HI	JRBAN. UPON ENTERING URN INTO N3 AND TURN PROCEED TO OLD TO DROP OFF AND PICK GHWAY AND PROCEED
	ALTERNA	TO THE RANK IN HILL STREET. TIVE 1.			
	ROAD (M ROAD NC	/I PINETOWN TAXI RANK, INTO HILL STREE 31) AND PROCEED ALONG (M31 TO M13 BE ORTH AND PROCEED TO OLD DUTCH ROAD ALONG THE SAME ROUTE IN REVERSE.	ECOMI	NG JAN SMUTS HIGH	WAY, LEFT INTO BEREA

CALIFORNIA SALAR

transport

Department: Transport Province of KwaZulu-Natal GAZETTE LGKZNG29-2018-OCT REGION: ALL

12.3 PINETOWN TO MPUMALANGA T/SHIP.

12.3	PINETOWN TO MPUMALANGA T/SHIP.
	1.1. FROM PINETOWN HILL STREET TAXI RANK TURN RIGHT HILL STREET THEN JOINING ANDERSON ROAD - TURN LEFT AT THE ROBOT INTO OLD MAIN RD, RIGHT INTO M13 PROCEED TO KLOOF TAXI STOP-DROPPING –TO GILLITS TAXI STOP DROPPING AND PICKING UP PASSENGERS- TO EMBERTON TAXI STOP DROPPING AND PICKING UP PASSENGERS –TO POLO PONY TAXI STOP DROPPING AND PICKING UP PASSENGERS JOIN N3-TO CLIFFDALE TAXI STOP DROPPING AND PICKING UP PASSENGERS –ON THE N3 AT THE HAMMARSDALE INTERCHANGE TURN LEFT INTO P385 PASS WALLERS GARAGE TAXI STOP DROPPING AND PICKING UP PASSENGERS-HAMMARSDALE (WEBBER) TAXI STOP DROPPING AND PICKING UP PASSENGERS-CROSS THE BRIDGE TOWARDS MPUMALANGA T/SHIP TURN LEFT TO UNIT 6(H) TAXI STOP DROPPING AND PICKING UP PASSENGERS-TO UNIT 3 (C) TAXI STOP DROPPING AND PICKING UP PASSENGERS UNIT 4(D) TAXI STOP DROPPING AND PICKING UP PASSENGERS-UNIT 1 (A), BACK TO MPUMALANGA TAXI RANK DROPPING AND PICKING UP PASSENGERS AND RETURN TO PINETOWN TAXI RANK ALONG THE SAME ROUTE.
	NB : ROUTE TO BE OPERATED STRICTLY IN ACCORDANCE WITH AGREEMENT WITH MPUMALANGA TAXI ASSOCIATION – LIMITED TO 37 VEHICLES PER DAY.
	1.2 PINETOWN TAXI RANK TO HAMMARSDALE INDUSTRIAL AREA.
	FROM PINETOWN HILL STREET TAXI RANK, RIGHT HILL STREET THEN JOINING ANDERSON ROAD TURN LEFT INTO OLD MAIN RD PROCEED AND TURN RIGHT INTO M13 PASS KLOOF, DROOPING AND PICKING UP PASSENGERS, TO MAYTIME, DROPPING AND PICKING UP PASSENGERS, TO GILLITS DROPPING AND PICKING UP PASSENGERS, TO EMBERTON DROPPING AND PICKING UP PASSENGERS, TO POLO PONY DROPPING AND PICKING UP PASSENGERS- JOINING N3 CLIFFDALE TAXI STOP DROPPING AND PICKING UP PASSENGERS, AND RETURN TO N3 AND PROCEED TO HAMMARSDALE INTERCHANGE, LEFT INTO P385 DROPPING AND PICKING UP PASSENGERS, TO WALLERS GARAGE, DROPPING AND PICKING UP PASSENGERS, TURN LEFT TOWARDS HAMMARSDALE INDUSTRIAL AREA, DROPPING AND PICKING UP PASSENGERS, TURN RIGHT TO HAMMARSDALE SHOPPING CENTRE DROPPING AND PICKING UP PASSENGERS, TURN RIGHT TO UMLABA VILLAGE, DROPPING AND PICKING UP PASSENGERS, RETURN BACK TO PINETOWN ALONG THE SAME ROUTE DROPPING AND PICKING UP PASSENGERS AND RETURN ALONG THE SAME ROUTE IN REVERSE.
	NB : ROUTE TO BE OPERATED STRICTLY IN ACCORDANCE WITH AGREEMENT WITH MPUMALANGA TAXI ASSOCIATION – LIMITED TO 37 VEHICLES PER DAY.
12.4	4. PINETOWN TO SPRINGFIELD PARK.
	FROM HILL STREET TAXI RANK INTO HILL STREET, INTO ANDERSON ROAD, RIGHT INTO OLD MAIN ROAD (M31) LEFT INTO ST. JOHNS AVENUE (M19), PROCEED ALONG M19 TO THE INTERSECTION WITH N2. TURNS LEFT SERVICE ROAD, RIGHT INANDA ROAD (M21) AND PROCEED TO SPRINGFIELD INDUSTRIAL PARK ALONG PALMFIELD ROAD (PICK UP AND DROP OFF) AND RETURN ALONG THE SAME ROUTE TO PINETOWN IN REVERSE. NB: NO RANKING IS PERMITTED IN SPRINGFIELD AND PASSENGERS MAY ONLY BE PICKED UP AND OR SET AT DESIGNATED TAXI STOPS.
12.5	PINETOWN TO WESTWOOD MALL VIA WESTVILLE NORTH.
	FROM PINETOWN HILL STREET NO 580 RIGHT INTO ANDERSON ROAD RIGHT INTO OLD MAIN ROAD, PROCEED TO COWIES HILL JOIN M13, PICK UP AND DROP OFF ALONG THE ROUTE E.G. WESTVILLE CENTRE AND RETURN LEFT INTO UNIVERSITY ROAD / ESSEX TERRANCE INTO WESTWOOD MALL RANK AND RETURN.
12.6	PINETOWN TO UNIVERSITY OF KWAZULU NATAL VIA WESTVILLE NORTH.
	FROM HILL STREET TAXI RANK, RIGHT INTO ANDERSON, RIGHT INTO OLD MAIN ROAD, PROCEED TO COWIES HILL AND JOIN M13, DROP AND PICK UP PASSENGERS AT WESTVILLE CENTRE AND PROCEED STRAIGHT TO UNIVERSITY WESTVILLE CAMPUS AND RETURN USING THE SAME ROUTE. CONDITIONS NO DROPPING OR PICKING UP OF PASSENGERS OUTSIDE WESTWOOD MALL (UNIVERSITY ROAD/ESSEX TERRACE) ON RETURN TRIP.
12.7	FROM PINETOWN HILL STREET TAXI RANK TURN RIGHT INTO HILL STREET, JOINING ANDERSON ROAD, RIGHT INTO OLD MAIN ROAD PICKING UP PASSENGERS, TURN LEFT AT ST. JOHNS AVENUE (M19), TURN LEFT INTO N2, INTO THE M41 OFF-RAMP INTO PHOENIX HIGHWAY AND PROCEED TO HILL STREET TAXI RANK IN REVERSE.



# transport

Department: Transport **Province of KwaZulu-Natal** 

## GAZETTE LGKZNG29-2018-OCT REGION: ALL

#### 12.8 PINETOWN TO ISIPINGO

FROM PINETOWN HILL STREET TAXI RANK SAME AS UMLAZI NMR UP TO N2, LEFT EXIT 154 LEFT INTO GRIMSBY ROAD, PASS CLAIRWOOD HOSPITAL TAXI STOP, DROPPING PASSENGERS-TAKE RIGHT INTO M30/SOUTH COAST ROAD, LEFT INTO PRINCE MCWAYIZENI DRIVE, LEFT INTO OLD SOUTH COAST ROAD, LEFT INTO R102 DROPPING PASSENGERS, BECOMING JEFFELS ROAD, LEFT ALONG JEFFELS ROAD, RIGHT INTO OLD MAIN ROAD AND RANK AT THE INTERSECTION OF OLD MAIN ROAD AND PARDY ROAD. RETURN TRIP: RETURN TO M35/OLD MAIN ROAD, TURN RIGHT INTO R102 AND LEFT INTO N2 AND TAKE LEFT TO N3 TAKE LEFT INTO M13, TAKE LEFT EDEN ROAD, RIGHT M5/ STAPLETON ROAD, LEFT M31/OLD MAIN ROAD, TURN RIGHT INTO ESCOMBE ROAD, DROPPING PASSENGERS AT FRAME TAXI STOP, TURN LEFT TAKE SHEPSTONE ROAD, TURN RIGHT INTO CROMPTON STREET DROPPING PASSENGERS –TURN RIGHT INTO OLD MAIN ROAD, LEFT ANDERSON ROAD, LEFT STANFIELD LANE, RIGHT HILL STREET TAXI RANK.

		<b>transport</b> Department: Transport Province of KwaZulu-Natal		GAZETTE LGKZNG29-2018- OCT REGION: ALL
1)	Application I	Number: APP0099566	2)	Gazette Number: LGKZNG29-2018-OCT
3)	Applicant: SI ID NO. 91012 Association:		4)	Applicant Address: PO BOX 947 ULUNDI 3838
5)	Existing Lice ID NO. NOT A	ence Holder: NOT APPLICABLE APPLICABLE	6)	Existing Licence Holder Address: NOT APPLICABLE
7)	Type of appl	ication: NEW OPERATING LICENCE	8)	Operating Licence Number: NOTAVAILABLE
9)	Vehicle Type	: OTHER	10)	1 X 0 (SEATED)
11)	Region: ZUL	ULAND		
12.1	MAIN RO/ STRAIGH DROP OF ROAD AN	AD STRAIGHT TO JOIN INKOSI GUMEDE S T TO PRINCESS MAGOGO STREET AND JO F AT MBHASOBHENI P. SCHOOL AND THE	TREET DIN KIN	EN AT MABENDLANE THEN JOIN MABEDLANE AND CROSS THE SIZA BRIDGE, DRIVE NG ZWELITHINI STREET, AND TURN LEFT TO DABULAMANZI SCHOOL THEN TO SECTION C AT MAHLABATHINI PRIMARY SCHOOL AND

	<b>transport</b> Department:         Transport         Province of KwaZulu-Natal		GAZETTE LGKZNG29-2018- OCT REGION: ALL
1)	Application Number: APP0103170	2)	Gazette Number: LGKZNG29-2018-OCT
3)	Applicant: CHIPPAS BUS SERVICE ID NO. 2000/072998/23 Association: NOT AVAILABLE	4)	Applicant Address: P.O BOX 91 DANHAUSER 3080
5)	Existing Licence Holder: G H DESAI T/A CHIPPAS BUS SERVICE G H DESAI T/A CHIPPAS BUS SERVICE ID NO. 5601145073086	6)	Existing Licence Holder Address: P.O BOX 91 DANHAUSER 3080
7)	Type of application: NORMAL TRANSFER AND CONVERSION	8)	Operating Licence Number: 255628
9)	Vehicle Type: BUS	10)	1 X 65 (SEATED) + 25 (STANDING)
11)	Region: UTHUKELA		
12.1	AS PER ANNEXTURE FOR CHIPPASVARIOUS ROUT	TES	

		<b>transport</b> Department: Transport Province of KwaZulu-Natal		GAZETTE LGKZNG29-2018- OCT REGION: ALL
1)	Application N	Number: APP0103191	2)	Gazette Number: LGKZNG29-2018-OCT
3)	ID NO. 2000/0	HIPPAS BUS SERVICE 072998/23 NOT AVAILABLE	4)	Applicant Address: P.O BOX 91 DANHAUSER 3080
5)		nce Holder: G H DESAI T/A CHIPPAS BUS H DESAI T/A CHIPPAS BUS SERVICE 45073086	6)	Existing Licence Holder Address: P.O BOX 91 DANHAUSER 3080
7)	<b>Type of appli</b> CONVERSIO	ication: NORMAL TRANSFER AND N	8)	Operating Licence Number: 255672
9)	Vehicle Type	: BUS	10)	1 X 69 (SEATED) + 0 (STANDING)
11)	Region: UTH	UKELA		
12.1	AS PER A	NNEXTURE FOR CHIPPASVARIOUS ROU	TES	

	<b>transport</b> Department:         Transport         Province of KwaZulu-Natal		GAZETTE LGKZNG29-2018- OCT REGION: ALL
1)	Application Number: APP0103193	2)	Gazette Number: LGKZNG29-2018-OCT
3)	Applicant: CHIPPAS BUS SERVICES ID NO. 2000/072998/23 Association: NOT AVAILABLE	4)	Applicant Address: P.O BOX 91 DANHAUSER 3080
5)	Existing Licence Holder: G H DESAI T/A CHIPPAS BUS SERVICE G H DESAI T/A CHIPPAS BUS SERVICE ID NO. 5601145073086	6)	Existing Licence Holder Address: P.O BOX 91 DANHAUSER 3080
7)	Type of application: NORMAL TRANSFER AND CONVERSION	8)	Operating Licence Number: 1325503
9)	Vehicle Type: BUS	10)	1 X 32 (SEATED) + 0 (STANDING)
11)	Region: UTHUKELA		
12.1	AS PER ANNEXTURE FOR CHIPPASVARIOUS ROUT	TES	

		<b>transport</b> Department: Transport Province of KwaZulu-Natal		GAZETTE LGKZNG29-2018- OCT REGION: ALL	
1)	Application N	lumber: APP0103510	2)	Gazette Number: LGKZNG29-2018-OCT	
3)	ID NO. 2000/0	CHIPPAS BUS SERVICE 072998/23 NOT AVAILABLE	4)	Applicant Address: P.O BOX 91 DANNHAUSER 3080	
5)		nce Holder: G H DESAI T/A CHIPPAS BUS I DESAI T/A CHIPPAS BUS SERVICE 45073086	6)	Existing Licence Holder Address: P.O BOX 91 DANNHAUSER 3080	
7)		cation: RENEWAL AND NORMAL	8)	Operating Licence Number: 252556	
9)	Vehicle Type	: BUS	10)	1 X 64 (SEATED) + 16 (STANDING)	
11)	Region: UTH	UKELA			
12.1	AS PER A	NNEXTURE FOR CHIPPASVARIOUS ROUT	ES		

		<b>transport</b> Department: Transport Province of KwaZulu-Natal		GAZETTE LGKZNG29-2018- OCT REGION: ALL
1)	Application N	Jumber: APP0103514	2)	Gazette Number: LGKZNG29-2018-OCT
3)	ID NO. 2000/0	CHIPPAS BUS SERVICE 072998/23 NOT AVAILABLE	4)	Applicant Address: P.O BOX 91 DANHAUSER 3080
5)		nce Holder: G H DESAI T/A CHIPPAS BUS I DESAI T/A CHIPPAS BUS SERVICE 45073086	6)	Existing Licence Holder Address: P.O BOX 91 DANHAUSER 3080
7)		cation: RENEWAL AND NORMAL	8)	<b>Operating Licence Number:</b> 255625
9)	Vehicle Type	: BUS	10)	1 X 33 (SEATED) + 8 (STANDING)
11)	Region: UTH	UKELA		
12.1	AS PER A	NNEXTURE FOR CHIPPASVARIOUS ROUT	TES	

		<b>transport</b> Department: Transport Province of KwaZulu-Natal		GAZETTE LGKZNG29-2018- OCT REGION: ALL
1)	Application N	Number: APP0103515	2)	Gazette Number: LGKZNG29-2018-OCT
3)	ID NO. 2000/0	HIPPAS BUS SERVICE 072998/23 NOT AVAILABLE	4)	Applicant Address: P.O BOX 91 DANNHAUSER 3080
5)		nce Holder: G H DESAI T/A CHIPPAS BUS H DESAI T/A CHIPPAS BUS SERVICE 45073086	6)	Existing Licence Holder Address: P.O BOX 91 DANNHAUSER 3080
7)		cation: RENEWAL AND NORMAL	8)	Operating Licence Number: 255671
9)	Vehicle Type	: BUS	10)	1 X 66 (SEATED) + 0 (STANDING)
11)	Region: UTH	UKELA		
12.1	AS PER A	NNEXTURE FOR CHIPPASVARIOUS ROUT	TES	

		<b>transport</b> Department: Transport Province of KwaZulu-Natal		GAZETTE LGKZNG29-2018- OCT REGION: ALL
1)	Application N	Number: APP0103518	2)	Gazette Number: LGKZNG29-2018-OCT
3)	ID NO. 2000/0	HIPPAS BUS SERVICE 072998/23 NOT AVAILABLE	4)	Applicant Address: P.O BOX 91 DANHAUSER 3080
5)		e <b>nce Holder:</b> G H DESAI T/A CHIPPAS BUS H DESAI T/A CHIPPAS BUS SERVICE 45073086	6)	Existing Licence Holder Address: P.O BOX 91 DANHAUSER 3080
7)		ication: RENEWAL AND NORMAL	8)	Operating Licence Number: 254988
9)	Vehicle Type	: BUS	10)	1 X 79 (SEATED) + 30 (STANDING)
11)	Region: UTH	UKELA		
12.1	AS PER A	NNEXTURE FOR CHIPPASVARIOUS ROU	TES	

		<b>transport</b> Department: Transport Province of KwaZulu-Natal		GAZETTE LGKZNG29-2018- OCT REGION: ALL
1)	Application N	lumber: APP0103522	2)	Gazette Number: LGKZNG29-2018-OCT
3)	ID NO. 2000/0	CHIPPAS BUS SERVICE 072998/23 NOT AVAILABLE	4)	Applicant Address: P.O BOX 91 DANNHAUSER 3080
5)		nce Holder: G H DESAI T/A CHIPPAS BUS I DESAI T/A CHIPPAS BUS SERVICE 45073086	6)	Existing Licence Holder Address: P.O BOX 91 DANNHAUSER 3080
7)		cation: RENEWAL AND NORMAL	8)	Operating Licence Number: 253497
9)	Vehicle Type	: BUS	10)	1 X 64 (SEATED) + 18 (STANDING)
11)	Region: UTH	UKELA		
12.1	AS PER A	NNEXTURE FOR CHIPPASVARIOUS ROUT	ES	

×.		24	transport			
2			transport Department:			GAZETTE
			Transport			LGKZNG29-2018- OCT
	ALASISUKUME	AU	Province of KwaZulu-Natal			REGION: ALL
1)	App	olication N	lumber: APP0103930	2)	Gazette Number: LG	KZNG29-2018-OCT
3)	ID N	<b>NO</b> . 630114	E MASONDO 45523086 HLAHLINDLELA TAXI ASSOCIATION	4)	Applicant Address: P.O.BOX 2116 MONDLO, VRYHEID KWAZULU-NATAL	
5)			<b>nce Holder:</b> NOT APPLICABLE PPLICABLE	6)	3135 <b>Existing Licence Hol</b> NOT APPLICABLE	der Address:
7)	Тур	e of appli	cation: NEW OPERATING LICENCE	8)	<b>Operating Licence N</b> LGKZN0803000209	umber:
9)	Veh	nicle Type:	MINIBUS	10)	1 X 15 (SEATED) + 0	(STANDING)
11)	Reg	gion: ZULL	JLAND	6		
12.1	1	FROM MV	UNYANE TAXI RANK TO VRYHEID			
	FROM MVUHYANE TAXI RANK JOIN P199, PROCEED TO THE INTERSECTION TO MEET P258 WHICH IS MONDLO, NQUTU ROAD, TURN RIGHT UNTIL YOU REACH EMONDLO, AT THE FOUR WAY STOP, TURN RIGHT AT GOBINSIMBI ROAD, TURN LEFT R14 TO VRYHEID INTO VRYHEID ROAD, INTO R34, TURN INTO CHURCH STREET, AND PROCEED INTO THE VRYHEID PLAZA TAXI RANK, PICK UP AND RETURN,					
12.2	1	FROM MV	UNYANE TO NQUTU			
	-	TURN LEF	UNYANE TAXI RANK JOIN P199, AT THE IN T AND PROCEED TO NQUTU TAXI RANK, ( HE SAME ROUTE.			
12.3	I	FROM MV	UNYANE TO JOHANESSBURG			
	     -	BLOODRIN REACH N1 CONTINUE TAXI RANI	UNYANE TAXI RANK, JOIN P199 TO P258, 1 /ER ROAD, TURN RIGHT AND PASS BLOOI 11, TURN RIGHT TO VOLKSRUST, USING R E STANDERTON, TURN RIGHT USING P4/4 K, OFF LOAD PASSENGERS AND PROCEEI K, OFF LOAD AND PICK UP AND RETURN A	DRIVE 23, CO TO N D ALC	ER TAKE R34, PASS U DNTINUE ON P4/6, TH TO HEIDELBERG, TU NG N3 AND PROCEEI	TRECHT, UNTIL YOU AT BECOMES P4/5, JRN TO VOSLOORUS
12.4	I	FROM MV	UNYANE TO DURBAN			
	FROM MNUVYANE TAXI RANK, JOIN P199 AT THE STOP SIGN, TURN RIGHT USING P258 AND PASS MONDLO, TURN RIGHT INTO R14 AND PASS VRYHEID INTO R34 AND PASS MELMOTH, TURN RIGHT INTO R34, PASS MELMOTH INTO R32 AND PASS ESHOWE INTO R20, PASS GINGINDLOVU INTO R23 INTO STANGER AND PASS INTO R15 INTO FREEWAY R28, OFF RAMP BALLITO, INTO UMGENI ROAD, PASS DURBAN STATION INTO SOLDIERS WAY, PROCEED TO BEREA MARKET AND INTO UNIVERSITY PARK TAXI RANK AND RETURN ALONG THE SAME ROUTE.					
12.5	I	MVUNYAN	IE TO NEWCASTLE			
		OF NQUTI OSIZWEN	UNYANE TAXI RANK, JOIN P199, TURN LEF J TO BLOOD RIVER, PROCEED ALONG R34 I ROAD, TURN LEFT INTO N11 TURN LEFT PROCEED TO NEWCASTLE TAXI RANK ANI	4, ANE SHOF	PASS UTRECHT, TU TLY AND TURN RIGH	RN LEFT INTO R37, INTO T INTO R84 INTO ALLEN
12.6	T	MVUNYAN	IE TO DUNDEE			
	 	MONDLO, INTO R33,	UNYANE TAXI RANK, JOIN P199 AT THE IN AND PROCEED AND PASS NKANDE PASS TURN LEFT DUNDEE TAXI RANK AND PRO ND RETURN ALONG THE SAME ROUTE	GRA	CE INTO P54, TURN RI	GHT TO BLOODRIVER,

		<b>transport</b> Department: Transport <b>Province of KwaZulu-Natal</b>		GAZETTE LGKZNG29-2018- OCT REGION: ALL
1)	Application I	Number: APP0103937	2)	Gazette Number: LGKZNG29-2018-OCT
3)	Applicant: S ID NO. 61012 Association:		4)	Applicant Address: 50 CROFTDENE DRIVE CHATSWORTH DURBAN KWA-ZULU NATAL 4092
5)		ence Holder: NOT APPLICABLE APPLICABLE	6)	Existing Licence Holder Address: NOT APPLICABLE
7)	Type of appl	ication: NEW OPERATING LICENCE	8)	Operating Licence Number: LKNKZN0115006
9)	Vehicle Type	: MINIBUS TAXI	10)	1 X 9-16 (SEATED) + 0 (STANDING)
11)	Region: NIN	GIZMU 2		
12.1	5. FROM	CHECKERS CENTRE IN JOYHURST STR	EET IN C	HATSWORTH, TO DURBAN:
	From Checkers Centre in Joyhurst Street, Chatsworth, right into Main Street, left into Chatsdene Street, right into Florence Nightingale Drive, left into Higginson Highway, right into Crossmoor Drive, left into Moorcross Drive, left into Road 1124 up until the corner with Klaarwater Drive, and return along Road 1124, left into Moorcross Drive, into Arena Park Drive, right into Moorton Drive, left into Road 751, left into Road 701, right into 702, right into Road 502, left into Road 501, right into Arena Park Drive, left into Chatsworth Circle, right into Main Street, into Road 301, right into Woodhurst Drive, into Collier Avenue, right into Chatsworth Main Road, into Pelican Drive, left into Havenside Drive, right into Impala Drive, right into Higginson Highway, into Grimbys Road, left into South Coast Road, right into Southern Freeway, left into Moore Road, right into Warwick Avenue, right into Alice Street, right into Prince Edward Street into Rank 116 and return along Prince Alfred, into Smith Street, into Southern Freeway and return along the forward route in reverse.			

			<b>transport</b> Department: Transport Province of KwaZulu-Natal		GAZETTE LGKZNG29-2018- OCT REGION: ALL
1)	Applic	cation N	lumber: APP0103947	2)	Gazette Number: LGKZNG29-2018-OCT
3)	ID NO Assoc	. 53041	_ BUTHELEZI 25423088 NEWTOWN ABC TRANS MINIBUS S.	4)	Applicant Address: A 83 SICELO ROAD NEWTOWN 4310
5)			nce Holder: NOT APPLICABLE APPLICABLE	6)	Existing Licence Holder Address: NOT APPLICABLE
7)	Туре	of appli	cation: NEW OPERATING LICENCE	8)	Operating Licence Number: LKNKZN0151793
9)	Vehic	le Type	: MINIBUS	10)	1 X 15 (SEATED) + 0 (STANDING)
11)	Regio	n: GRE	ATER NORTH		
	<ul> <li>APPROVED ROUTES 1,2,3,4,5         NEWTOWN ABC TRANS MINIBUS OWNERS ASSOCIATION         ROUTE 1         </li> <li>INNER CIRCLE ROUTES WITHIN NEWTOWN A,B,&amp;C, SOWETO &amp; INANDA GLEBE</li> </ul> <li>A. From a taxi rank corner of King Bhekuzulu Road and an Access Road to         <ul> <li>Newtown "A", left into King Bhekuzulu Road, turn right proceeding along King Bhekuzulu Road, turn left before             Market, proceed along this road parallel to Soweto, proceed until intersection with King Bhekuzulu Road, proce             to the rank corner of King Bhekuzulu Road and the road to Inanda Newtown "A".</li> <li>B. From the rank in (1) above, left into King Bhekuzulu Road, left into unnamed road to Inanda Glebe.             Turn left and proceed along an unnamed road until intersection with Soweto Grove, left into Soweto Grove, turr             right into King Bhekuzulu Road and the access road to             Newtown "A", turn right into King Bhekuzulu Road and the access road to             Newtown "A", turn right into King Bhekuzulu Road, right into an access road to             Newtown "A", turn right into Somlandela Drive, into Siyaya Road, left into King Bhekuzulu Road, left into             Sinamuva Drive, along Sandlwana Drive, into Siyaya Road, left into King Bhekuzulu Road, left             into Sandlwana Drive, along Sandlwana Drive, into Siyaya Road, left into King Bhekuzulu Road, left             into Sandlwana Drive, along Sandlwana Drive, into Siyaya Road, left into King Bhekuzulu Road, left             into Somlandela Drive, right into an unnamed road, left into Ithendele Drive, left into             Newtown "A", turn right into M25         </li> <li>D. From the rank corner of King Bhekuzulu Road and access road to         <ul>             Newtown "A", right into M25</ul></li>             D. From a Taxi Rank corner of King Bhekuzulu Road and access road to             Newtown "A", right into King Bhekuzulu Road, into access roa</ul></li>				WETO & INANDA GLEBE cess Road to ling along King Bhekuzulu Road, turn left before the ntil intersection with King Bhekuzulu Road, proceed nda Newtown "A". proceed turn left t into unnamed road to Inanda Glebe. n with Soweto Grove, left into Soweto Grove, turn yaya Road, left into King Bhekuzulu Road, right into left into Phaphama Avenue, turn right into M25 ss road to n access road, left into King Bhekuzulu Road, left ad, right into King Bhekuzulu Road, left and road, left into Ithendele Drive, left into amed road, left into Ithendele Drive, left into d, into Soweto Grove, right into Senzakahle Walk,

		<b>transport</b> Department: Transport Province of KwaZulu-Natal	GAZETTE LGKZNG29-2018- OCT REGION: ALL
12.2	ROUTE 2 2. FROM DESTINAT	ANY OF THE ABOVE ROUTES TO THE FOLLWING FIONS:	
	2.1. Beste	er's Taxi Rank	
	King E Road,	any of the Inner Circle Routes above, into King Bhekuzulu Road, along Bhekuzulu Road, left into Ithendele Drive, left into Ntuzuma Access right into the on-ramp to the M25, right into Bester's Taxi Rank and along the same route in reverse.	
	2.2. Kwam	ashu Cross Roads	
	Malandela	of the Inner Circle Routes above into M25, right proceeding along M25 on-r Road off-ramp, right into Malandela Road, and proceed turning right into K return along the same route in reverse.	
	2.3. Kwam	ashu Station	
	From any o	of the Inner Circle Routes above into Ithendele Road into:	
		la Road, proceed along Nyala Road, right into Bhejane Road and Kwamashu Taxi Rank and return along the same route in reverse.	
		la Road, left into Sibisi Road, right into Bhejane Road and proceed ishu Taxi Rank and return along the same route in reverse.	

12.3	ROUTE 3	<b>transport</b> Department: Transport Province of KwaZulu-Natal		GAZETTE LGKZNG29-2018- OCT REGION: ALL
12.0		RD ROUTE: FROM ANY OF THE IN	NER CIRCLE ROUTE	
	3. DURBA	N (AND RETURN AS PER ROUTE	S IN 5)	
	3.1. Old No	orth Coast Road		
	Road into	st Road pass Connaught Bridge into Soldiers Way, Soldiers Way Taxi Ra Road Taxi Rank.	o Umgeni Road, along Umgeni ink into Field Street, Leopold Street	, Warwick Avenue into
	3.2. Via Sp	aghetti Junction		
		np to Spaghetti Junction along N3, Road Taxi Rank.	nto Old Dutch Road, left into Cente	nary Road and proceed to
	3.3. Via Po	int		
			ad, Point Road, Bay Terrace, Stang ht into Field Street, Right into Soldi	
		TED FROM PICKING UP OR SETT ORDNANCE ROAD ON FORWAR	ING DOWN INTERMEDIATE PASS D AND RETURN JOURNEYS).	SENGERS FROM ARGYLE
12.4				
	ROUTE 4 4. PINETC	WN		
	ramp, right Crompton	into the M19, into Shepstone Road	ve, into and along the M25, right into , Old Main Road, Escom Road, She ; into Anderson Road and proceed t	epstone Road, right into
	OR			
	Malcolm R Road, into	oad, Albert Road, Alexander Road	Trafford Road, Hillclimb Road, Kha o Westmed and return along Alexa Road and proceed to Hill Street Ta	nder Road, left into Richmond

GAZETTE

LGKZNG29-2018-

**REGION: ALL** 

ост



transport

Department: Transport **Province of KwaZulu-Natal** 

### 12.5 |ROUTE 5

5. RETURN ROUTES: DURBAN TO NEWTOWN A, B &C

5.1. Soldier's Way Taxi Rank

Soldier's Way Taxi Rank, into Field Street, into Albert Street, into Umgeni Road, across Connaught Bridge, into North Coast Road; onto the M25, into Ntuzuma Access Road off-ramp, left into Ntuzuma Access Road and proceed along any of the Inner Circle Routes in reverse.

5.2. Soldier's Way Taxi Rank

From Soldiers Way Taxi Rank, into Field Street, left into Leopold Street, into Canongate Road, into the Western Freeway (N3), onto the N2, along the Kwamashu Highway (M25), into Ntuzuma Access Road off-ramp, left into Ntuzuma Access Road and proceed along any of the Inner Circle Routes in reverse.

5.3. Centenary Road Taxi Rank

From Centenary Road Taxi Rank, into Market Road, left into Alice Street, left into Albert Street, into Umgeni Road, into North Coast Road, into the M25, into Ntuzuma Access Road off-ramp, left into Ntuzuma Access Road, and proceed along any of the Inner Circle Routes in reverse.

5.4. Centenary Road Taxi Rank

From Centenary Taxi Rank, into Market Road, right into Leopold Street, into Canongate Road, into the Western Freeway (N3), into the N2, along the N2, into Kwamashu Highway (M25), into Ntuzuma Access Road off-ramp, left into Ntuzuma Access Road and proceed along any of the Inner Routes in reverse.

5		transport Department:		GAZETTE LGKZNG29-2018-
Z	AND	Transport Province of KwaZulu-Natal		OCT REGION: ALL
1)	Application	Number: APP0103967	2)	Gazette Number: LGKZNG29-2018-OCT
3)	Applicant: ID NO. 6612	FM MDLALOSE 2015646082 1: MONDLO & DISTRICT TAXI OWNERS	4)	Applicant Address: P O BOX 1564 EMONDLO KWAZULU- NATAL 3105
5)		<b>Cence Holder:</b> NOT APPLICABLE APPLICABLE	6)	Existing Licence Holder Address: NOT APPLICABLE
7)	Type of app	blication: NEW OPERATING LICENCE	8)	Operating Licence Number: LGKZN0803000711
9)	Vehicle Typ	e: MINIBUS	10)	1 X 13 (SEATED) + 0 (STANDING)
11)	Region: ZU			
12.1	MONDLO	O TO DUNDEE		
	JOINING LEFT TO		GRACE,	OBINSIMBI, PICKING UP PASSENGERS, RIGHT TURN TO P54 TO BLOOD RIVER, TURN 33 / R68 TO DUNDEE TAXI RANK AND BACK
12.2	MONDLO	O TO DURBAN.		
	JOINING NKWALI STOP FO PASS UI DURBAN	NI TO ESHOWE, TO GINGINDLOVU, RIGH OR REFRESHMENTS, START BACK TO N2 MHLANGA ROCKS, RIGHT TO ARGYLE, LE	KSTADT T TO DOI 2, PASS S EFT TO U TO BERE	TO MELMOTH, JOINING R68 TO NDUNDULU TO KODWENI TO N2, MANDINI TO ULTRA CITY STANGER, LEFT TO BALLITO, RIGHT TO M4, JMNGENI ROAD, OFFLOAD PASSENGERS AT EA ROAD TO N3, RIGHT OLD MAIN ROAD TO
12.3	MONDLO	O TO VRYHEID		
	PASSEN MPOFIN PASSEN STREET TO CHU ROUTE STREET HOSPIT LANDRC ALONG	IGERS ON ALL WARDS, TURN LEFT TO R I SECONDARY SCHOOL, PASS VRYHEID IGERS TO MASONS STREET, EAST STRE , DEPUTASIE STREET, WEST STREET, EM RCH STREET AND CROSS UTRECHT STR ENTERING VRYHEID, FROM R34, PASS LA , UITLANDER, HEREN, AFRIKANER, BORE AL AND PRISON, BACK TO EAST STREET DS STREET, LEFT TO UTRECHT STREET, THE SAME ROUTE.	34, TURN STATION ET, HIGH MNET ST REET, TU AKE SIDE EN, MARH , TURN R	N, PROCEED TO CHURCH STREET, DELIVERING H STREET, PRESIDENT STREET, LANDROS IREET, PARK STREET, EDWARD STREET, BACK JRN RIGHT TO SHOPRITE TAXI RANK, SECOND E, PROCEEDED TO EAST CROSS SOUTH
12.4	MONDLO	O TO NEWCASTLE		
	PROCEE R37, PA RIGHT T	ED TO P411, RIGHT TO P54, PASS BLOOD	RIVER S	GOBINSIMBI STREET, PASS POLICE STATION, STORE, CROSS R33 TO R34, TURN LEFT TO REET AT THE LAST ROBOT, TURN LEFT AND ASSENGERS THE SAME ROUTE.
12.5	MONDLO	O TO NCOME PRISON		
	GOBINS LOAD AI PASSEN SHOPRI	ND LOAD PASSENGERS, BACK TO P54 TO IGERS, RIGHT TO R34, JOIN CHURCH STF	ATÍON TO D BLOOD REET, LE	O P258, RIGHT P54, RIGHT TO D1311, OFF O RIVER STORE, OFF LOAD AND LOAD

	<b>transport</b> Department:         Transport         Province of KwaZulu-Natal	GAZETTE LGKZNG29-2018- OCT REGION: ALL		
12.6	MONDLO TO MHLONGO FARM			
	FROM MONDLO TAXI RANK, PICK UP PASSENGERS, TURN RIGHT GOBINSIMBI STREET, JOIN P258, LEFT D1360, LEFT TO D238, CON RANK, OFF LOAD AND LOAD PASSENGERS, RETURN TO MONDLO	TINUE TO MHLONGO FARM TAXI		
12.7	MONDLO TO MVUNYANE			
	FROM MONDLO TAXI RANK, LOAD PASSENGERS, RIGHT TO 3RD A STREET, JOIN P258, LEFT TO P199, LEFT TO D1303, TURN RIGHT 1 OFF LOAD AND LOAD PASSENGERS, RETURN TO MONDLO TAXI F	O D1309, LEFT A3470 TO MVUNYANE,		
12.8	MONDLO TO ULUNDI			
	MONDLO TAXI RANK, RIGHT TO 3RD AVENUE, PROCEED TO P463, ULUNDI TAXI RANK, OFF LOAD PASSENGERS AND RETURN.	RIGHT TO R34, LEFT TO R68 TO		
12.9	6. MONDLO TO NQUTU.			
	STARTING POINT: MONDLO TAXI RANK, LEFT TO 3RD AVENUE TO PASS KWAMANYATHI BOTTLE STORE, PASS NTABABOMVU, TURN TURN LEFT TO TAXI RANK, RETURN BACK WITH PASSENGERS TH	LEFT TO P54, PROCEED TO NQUTU,		

×.			0 A 7 E T T E	
2	transport Department:		GAZETTE	
2	Transport		LGKZNG29-2018- OCT	
	Province of KwaZulu-Natal		REGION: ALL	
1)	Application Number: APP0103987	2)	Gazette Number: LGKZNG29-2018-OCT	
3)	Applicant: MP SITHOLE ID NO. 8606295716084 Association: POMEROY TAXI ASSOCIATION	4)	Applicant Address: P.O BOX 2011 POMEROY	
			3020	
5)	Existing Licence Holder: KI SITHOLE ID NO. 6711255275089	6)	Existing Licence Holder Address: 836 BARACUDA ROAD LAWLEY JOHANNESBURG KWA-ZULU NATAL 2000	
7)	Type of application: NORMAL TRANSFER	8)	<b>Operating Licence Number:</b> LGKZN0203000543	
9)	Vehicle Type: MINIBUS	10)	1 X 13 (SEATED) + 0 (STANDING)	
11)				
12.1	POMEROY TO TUGELA FERRY.			
	FROM POMEROY TAXI (SHEPSTONE STREET) TO TAXI RANK OFF- LOAD & LOAD AND RETURN	URN LEFT	ONTO R33 FOLLOW R33 TO TUGELA FERRY	
12.2	<ul> <li>TAXI RANK OFF- LOAD &amp; LOAD AND RETURN</li> <li>APPROVED ROUTES POMEROY TAXI ASSOCIATION POMEROY TO JOHANNESBURG:         <ul> <li>ALTERNATIVE 1 FROM: POMEROY TAXI RANK (SHEPSTONE STREET) TURN RIGHT INTO R33 POME FOLLOW R33 TO HELPMEKAAR, FOLLOW R33 TO WILSON STREET, DUNDEE, FROM WILSON ST TUI LEFT INTO VICTORIA STREET (R68), FROM VICTORIA STREET TURN RIGHT INTO KARL LANDMAN STREET (G86), FROM KARL LANDMAN STREET FOLLOW R68, FROM R68 TURN RIGHT INTO R621, FOLLOW R621 TO HATTINGSPRUIT, FROM HATTINGSPRUIT FOLLOW R621 TO DANNHAUSER, FROM DANNHAUSER FOLLOW R621 TO N11 TURN RIGHT ONTO N11 FOLLOW R621 TO DANNHAUSER, FROM DANNHAUSER FOLLOW R34 (MEHL), FOLLOW R34 TO MEMEL, FOLLOW R34 TO VREDE, FOLLOW R34 TO COMELIA (R103), FOLLOW R103 TO VILLERS, FROM VILLERS TURN RIGHT ONTO N1 FOLLOW R34 TO COMELIA (R103), FOLLOW R103 TO VILLERS, FROM N3 TURN LEFT ONTO R24 (MEMEL), FOLLOW R34 TO MEL, FOLLOW R34 TO VREDE, FOLLOW R34 TO COMELIA (R103), FOLLOW N3 TO JOHANNESBURG, FROM N3 TURN LEFT ONTO M2, FF</li> <li>M2 OFF- RAMP ONTO SIEMERT ROAD (M31), FROM SIMERT ROAD (M31) FOLLOW INTO END STREET FROM END STREET OFF RAMP ONTO ANDERSON STREET, FROM ANDERSON STREET TO NUGGET STREET, FROM NUGGET STREET TURN RIGHT INTO RISSIK STREET (M9), FROM RISSIK STREET (M9) TURN RIGHT INTO DEVILLERS STREET TURN LEFT INTO WANDERERS, FROM WANDERERS TURN LEFT INTO NOORD STREET JOHANNESBURG RAILWAY STATION TAXI RANK.</li> <li>RETURN. POMEROY TO JOHANNESBURG.</li> <li>RETURN NEGHT INTO RAXI RANK (SHEPSTONE STREET</li></ul></li></ul>			
12.3	FOMEROY TO DUNDEE FROM POMEROY TAXI RANK (SHEPSTONE STRE HELPMEKAAR, FOLLOW R33 TO WILSON STREE INTO VICTORIA STREET (R68), FROM VICTORIA AND LOAD AND RETURN.	T, DUNDE	EE, FROM WILSON STREET (R68) TURN RIGHT	

ð		Department:		GAZETTE
4	ALL SALE	Transport Province of KwaZulu-Natal		OCT REGION: ALL
1)	Application	n Number: APP0104194	2)	Gazette Number: LGKZNG29-2018-OCT
3)	ID NO. 750	SM NCWANE 7215758084 n: MALUKAZI TAXI ASSOCIATION	4)	Applicant Address: 10108 STREET LOT 3142 ILLOVO ADAMS 4001
5)		cence Holder: AT RADEBE 7275374081	6)	Existing Licence Holder Address: T 824 UMLAZI TOWNSHIP DURBAN KWA-ZULU NATAL 4031
7)	Type of ap	plication: DECEASED TRANSFER	8)	<b>Operating Licence Number:</b> LGKZN1203000274
9)		pe: MINIBUS	10)	1 X 13 (SEATED) + 0 (STANDING)
,	Region: NI			
12.1	AT THE POSTUI INTO R/	TAXI STOPS NEAR THE INTERSECTION M ROAD, RIGHT INTO M35 LEFT INTO	on with Roa Old Main Ro Off and Pi	I ROADS, ALONG POSTUM ROAD, PICKING UP ADS 6,5,4,3 AND 2 AND PROCEED ALONG DAD, LEFT INTO ALEXANDRA AVENUE, LEFT CK UP PASSENGERS AND RETURN TO RSE.
12.2	ROAD 2 2462, EI PICK NE 2403 IN RIGHT I LEFT IN 2103 (N LEFT A ALEXAN	2462, PICKING UP AT DESIGNATED TAX MAFEYZINI PRIMARY SCHOOL, 2456 A EAR ROAD 2430, TURN LEFT INTO ROA TO 2472 INTO 2474 PASSING 2475 ANE NTO SOUTH SPINAL ROAD, LEFT INTO ITO M35 AND PICK UP AT TAXI STOP O EAR SHELL GARAGE) AND PROCEED T THE FIRST ROBOT INTO OLD MAIN F	KI STOPS, PF ND 2403. TU AD 2455, RIG O CONTINUE O MR 80, PIC O M 35 AND PASSING RC ROAD (ISIPIN ALEXANDR/	A AVENUE TO RANK C IN ISIPINGO (NEAR
12.3	RIGHT I AND PR FIELD S RIGHT I	NTO PROSPECTON ROAD, CONTINUE COCEED LEFT INTO M4 (INKOSI ALBER STREET, INTO QUEEN STREET AND PF NTO ALBERT STREET, LEFT INTO LEC AND RETURN TO PHILANI VALLEY AL	E WITH PROS T LUTHULI), ROCEED TO I POLD STRE	S ROAD, CONTINUE TO WILCOX ROAD, TURN SPECTON ROAD AND TURN RIGHT INTO N2, TURN RIGHT INTO WEST STREET, LEFT INTO RANK 104. FROM QUEEN STREET TAXI RANK, ET, LEFT INTO MARKET ROAD, DIRECT INTO EMAINDER OF THE FORWARD ROUTE IN

		Department: Transport Province of KwaZulu-Natal		GAZETTE LGKZNG29-2018- OCT REGION: ALL	
1)	Applicatio	n Number: APP0104210	2)	Gazette Number: LGKZNG29-2018-OCT	
3)	ID NO. 200	: BLUEBANK BUS SERVICE 08/158999/23 on: NOT AVAILABLE	4)	Applicant Address: P.O BOX 584 LADYSMITH 3370	
5)	CC BLUE	icence Holder: BLUE BANK BUS SERVICES BANK BUS SERVICES CC 90/000597/23	6)	Existing Licence Holder Address: P.O BOX 584 LADYSMITH 3370	
7)	Type of a CONVERS	oplication: NORMAL TRANSFER AND	8)	Operating Licence Number: 1295881	
9)	Vehicle Ty	/pe: BUS	10)	1 X 32 (SEATED) + 7 (STANDING)	
11)	Region: U	THUKELA			
12.1	BLUE BANK BUS SERVICES (PTY) LTD THE CONVEYANCE OF PERSONS ON A PARTICULAR BUS ROUTE				
	AS PEI	R ROUTES ATTACHED			

	transport Department: Transport Province of KwaZulu-Natal		GAZETTE LGKZNG29-2018- OCT REGION: ALL
1)	Application Number: APP0104212	2)	Gazette Number: LGKZNG29-2018-OCT
3)	Applicant: Y KHALIVA ID NO. 6209195232088 Association: SOUTH & NORTH BEACH ADDINGTON TAXI ASSOCIATION	4)	Applicant Address: P O BOX 61045 BISHOPSGATE 4008
5)	Existing Licence Holder: NOT APPLICABLE ID NO. NOT APPLICABLE	6)	Existing Licence Holder Address: NOT APPLICABLE
7)	Type of application: NEW OPERATING LICENCE	8)	Operating Licence Number: LKNKZN0131771
9)	Vehicle Type: MINIBUS TAXI	10)	1 X 9-16 (SEATED) + 0 (STANDING)
11)	Region: DURBAN CENTRAL		
12.1	ADDINGTON HOSPITAL (RANK 112) TO BEREA R FROM RANK (112A) ON ERSKINE TERRACE ADD PICK AND DROP, RIGHT INTO GILLESPIE STREET ONTO MONTY NAICKER, PICK UP AND DROP ALC UP AND DROP OFF, ONTO DAVID WEBSTER, INTO INTO BOTANIC GARDENS ROAD PICK UP AND DF AND DROP OFF OPPOSITE BEREA CENTRE ON I ROAD TO RANK 112 A ADDINGTON HOSPITAL FR BEREA CENTRE, ONTO PIXLEY KASEME STREET BELL STREET, LEFT INTO PRINCE STREET RIGH TERRACE INTO RANK 112A AT ADDINGTON HOS WAY.	INGTON F PICK UF ONG THE O STEVE ROP OFF KING DIN COM BER T, RIGHT T INTO S	P DROP, LEFT INTO BOSCOMBE PLACE AND WAY. RIGHT INTO STALWART SIMELANE PICK BIKO ROAD, PICK UP AND DROP OFF. LEFT , LEFT INTO KING DINIZULU ROAD PICK UP IIZULU ROAD. RETURN TRIP FROM BEREA EA ROAD (KING DINIZULU ROAD) OPPOSITE INTO MAHATMA GHANDI ROAD, LEFT INTO OUTH BEACH AVENUE, LEFT INTO ERSKINE

		transport	GAZETTE
2		Department:	LGKZNG29-2018-
		Transport Province of KwaZulu-Natal	OCT REGION: ALL
12.2	BLUE LA	GOON 112C TO BEREA ROAD THROUGH ST ANDREWS.	
	AND DRC INTO SAN SOMTSE INTO GIL MAHATM ANDREW INTO ANT	ANK 112C ON SNELL PARADE, INTO SUNCOAST CASINO THE DP OFF, LEFT INTO SNELL PARADE, RIGHT INTO ARGYLE, LE NDOWN ROAD, PICK UP AND DROP OFF, LEFT INTO SOL HAF U ROAD, RIGHT INTO PLAYFAIR LEFT INTO K E MASINGA RO LESPIE STREET, RIGHT INTO PLAYFAIR, RIGHT INTO DR. PR A GHANDI, RIGHT INTO ANTON LEMBEDE, LEFT INTO BROAD (?S STREET, STOP AT THE DESIGNATED STOP AREA, THEN I TO LEMBEDE STREET, ONTO RANK 112B. PICKING UP AND D GNATED AREAS.	EFT INTO PLAYFAIR ROAD, RIGHT RRIS CRESCENT, LEFT INTO AD, RIGHT INTO BOSCOMBE, LEFT IXLEY KASEME ROAD, LEFT INTO O STREET, RIGHT INTO ST LEFT INTO JOSEPH NDULI, LEFT
	INTO PAF RIGHT IN FOR PICH DROP OF PLACE, L RIGHT IN RIGHT IN CASINO,	FROM RANK 112B IN BEREA ROAD (KING DINIZULU ROAD), RK STREET PICK UP AND DROP OFF, RIGHT INTO PARK STR TO ALEXANDER STREET, LEFT INTO ST ANDREWS STREET, & UP?S AND DROP OFF?S, LEFT INTO JOSEPH NDULI STREE F AND PICK UP ALONG THE WAY, LEFT INTO GILLESPIE STF EFT INTO K.E MASINGA ROAD, RIGHT INTO PLAYFAIR ROAD TO SOL HARRIS CRESCENT, RIGHT INTO SANDOWN ROAD, ITO ARGYLE ROAD, LEFT INTO SNELL PARADE, RIGHT INTO THEN RIGHT INTO SNELL PARADE, LEFT INTO RANK 112C. P THE WAY.	EET PICK UP AND DROP OFF, STOP AT THE DESIGNATED STOP T, RIGHT INTO DR PIXLEY KASEME REET, RIGHT INTO BOSCOMBE , LEFT INTO SOMTSEU ROAD, LEFT INTO PLAYFAIR ROAD, DESIGNATED STOP AT SUNCOAST
	FROM 11 112C ON LEFT INT ROAD, PI RIGHT IN NAICKER INTO JUL	ATIVE ROUTE 12C BLUE LAGOON THROUGH PINE STREET TO BEREA ROAI SNELL PARADE, INTO SUN COAST CASINO THE DESIGNATE O SNELL PARADE, RIGHT INTO ARGYLE, LEFT INTO PLAYFA ICK UP AND DROP OFF, LEFT INTO SOL HARRIS CRESCENT, ITO PLAYFAIR, LEFT INTO K.E MASINGA ROAD, RIGHT INTO E STREET, RIGHT INTO JOSEPH NDULI STREET, LEFT INTO D IUS NYERERE AVENUE, ONTO CENTENARY ROAD, LEFT INT GARDENS ROAD, LEFT INTO KING DINIZULU, DROPPING OF	D STOP, PICK UP AND DROP OFF, IR ROAD, RIGHT INTO SANDOWN LEFT INTO SOMTSEU ROAD, BOSCOMBE, ONTO MONTY AVID WEBSTER STREET, RIGHT TO STEVE BIKO ROAD, LEFT INTO
	INTO GIL	: FROM KING DINIZULU ROAD, OPPOSITE BEREA CENTRE OI LESPIE STREET, RIGHT INTO BOSCOMBE PLACE, PICKING U 7. LEFT INTO K.E MASINGA ROAD, RIGHT INTO PLAYFAIR RO.	JP AND DROPPING OFF ALONG
12.3	RANK 11	2B BEREA ROAD TO 112A ADDINGTON HOSPITAL.	
	STREET I STOP AT RIGHT IN GHANDI I AVENUE,	ANK 112B IN BEREA ROAD ( KING DINIZULU), PICK UP AND D PICK UP AND DROP OFF, RIGHT INTO ALEXANDER STREET, THE DESIGNATED STOP FOR PICK UPS AND DROP OFFS, LI ITO DR. PIXLEY KASEME DROP OFF AND PICK UP ALONG TH ROAD, THEN LEFT BELL STREET LEFT INTO PRINCE STREET , LEFT INTO ERSKINE TERRACE, ONTO RANK 112A ADDINGT NG THE WAY	LEFT INTO ST ANDREWS STREET, EFT INTO JOSEPH NDULI STREET, IE WAY, RIGHT INTO MAHATMA I, RIGHT INTO SOUTH BEACH
	STREET KASEME, AVENUE, BOTANIC	FROM RANK 112A ON ERSKINE TERRACE ADDINGTON HOS PICK AND DROP, RIGHT INTO GILLESPIE STREET PICK AND I , LEFT INTO MAHATMA GHANDI, RIGHT INTO ANTON LEMBEE , PICK UP AND DROP OFF, LEFT INTO M.L SULTAN, LEFT INTO GARDENS ROAD PICK UP AND DROP OFF, LEFT INTO KING FF OPPOSITE BEREA CENTRE ON BEREA ROAD (KING DINIZ	DROP, LEFT INTO DR. PIXLEY DE, RIGHT INTO JULIUS NYERERE O STEVE BIKO, LEFT INTO DINIZULU ROAD PICK UP AND



transport

Transport

GAZETTE LGKZNG29-2018-OCT

Province of KwaZulu-Natal

**REGION: ALL** 

12.4 FROM RANK 112B IN BEREA ROAD (KING DINIZULU ROAD), PICK UP AND DROP OFF, RIGHT INTO PARK STREET PICK UP AND DROP OFF, RIGHT INTO ALEXANDER STREET, LEFT INTO ST ANDREWS STOP AT THE DESIGNATED STOP FOR PICK UPS AND DROP OFFS, LEFT INTO JOSEPH NDULI STREET, RIGHT INTO DR PIXLEY KASEME DROP OFF AND PICK UP ALONG THE WAY, LEFT INTO GILLESPIE STREET, RIGHT INTO BOSCOMBE PLACE, LEFT INTO K.E MASINGA ROAD, RIGHT INTO PLAYFAIR ROAD, LEFT INTO SOMTSEU ROAD, RIGHT INTO SOL HARRIS CRESCENT, RIGHT INTO SANDOWN ROAD, LEFT INTO PLAYFAIR ROAD, RIGHT INTO ARGYLE ROAD, LEFT INTO SNELL PARADE, RIGHT INTO DESIGNATED STOP AT SUNCOAST CASINO, THEN RIGHT INTO SNELL PARADE, LEFT INTO RANK 112C.

#### RETURN

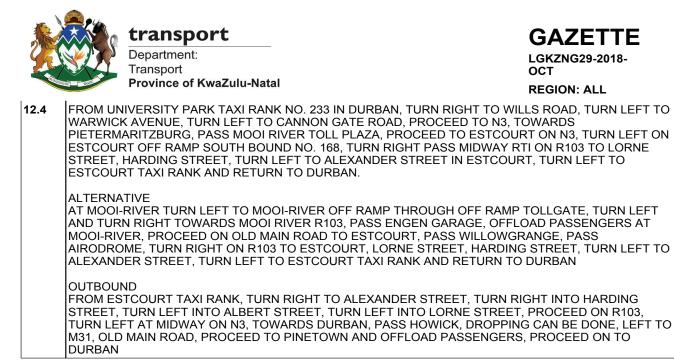
FROM RANK 112C ON SNELL PARADE, INTO SUNCOAST CASINO THE DESIGNATED STOP, PICK UP AND DROP OFF, LEFT INTO SNELL PARADE, RIGHT INTO ARGYLE, LEFT INTO PLAYFAIR ROAD, RIGHT INTO SANDOWN ROAD, PICK UP AND DROP OFF, LEFT INTO SOL HARRIS CRESCENT LEFT INTO SOMTSEU ROAD, RIGHT INTO PLAYFAIR, LEFT INTO K.E MASINGA ROAD, RIGHT INTO BOSCOMBE, LEFT INTO GILLESPIE STREET, RIGHT INTO PLAYFAIR RIGHT INTO DR. PIXLEY KASEME ROAD, LEFT INTO MAHATMA GHANDI, RIGHT INTO ANTON LEMBEDE, LEFT INTO BROAD STREET, RIGHT INTO ST ANDREWS STREET, STOP AT DESIGNATED STOP AREA, THEN LEFT INTO JOSEPH NDULI, LEFT INTO ANTON LEMBEDE STREET, RIGHT INTO JULIUS NYERERE AVENUE, RIGHT INTO DR. PIXLEY KASEME STREET, ONTO RANK 112B.

			transport Department: Transport Province of		tal			GAZETTE LGKZNG29-2018- OCT REGION: ALL
1)	Ар	plication N	Number: APP	)104266		2)	Gazette Number: LG	KZNG29-2018-OCT
3)	ID I		20629082	AND L.DIS <sup>-</sup>	T. TAXI OWNER	<b>4)</b> RS	Applicant Address: P O BOX 108 HLUHLUWE KWAZULU-NATAL 3960	
5)		isting Lice NO. 42090	<b>nce Holder:</b> S 45269084	A SITOLE		6)	Existing Licence Hol PO BOX 125 HLUHLUWE KWA ZULU NATAL KWA-ZULU NATAL 3960	lder Address:
7)	OP	ERATING	LICENCE	ASED TRAN	SFER AND NE			umber: LKNKZN0130171
9)		hicle Type				10)	1 X 14 (SEATED) + 0	(STANDING)
, <u> </u>		<u> </u>						
12.1		FROM HLI ROAD, PA R618 ROA	ASS BUSHLAN AD TO MTUBA	VN, TURN RI IDS AREA, M TUBA TOWN	IFEKAYI, CHAR	RTERS CF		, TURN LEFT ONTO N2 REA, TURN LEFT ONTO E ROUTE
12.2	.2 2.HLUHLUWE TO EMPANGENI FROM HLUHLUWE TURN RIGHT ONTO R22 ROAD PASS MKONGE FARM, TURN LEFT ONTO N2 ROAD PROCEED TO MTUBA, KWAMSANE, MFOLOZI, MBONAMBI AREA, TURN RIGHT ONTO D249 NSELENI ROAD, PROCEED ONTO D342 ROAD, RICHARDSBAY, TURN RIGHT ONTO N2 ROAD, PASS NSEZI RIVE TURN RIGHT ONTO R102 ROAD, PASS EMPANGENI RAIL AND BACK					ONTO D249 NSELENI		
12.3		FROM HLI DLANGEZ TO DOKO ROAD MA ROAD, PR PROCEEL	WA, ON R102 DWENI, TURI DADENI, PRO OCEED ONT O ONTO N2 R0	VN, USING T ROAD PAS RIGHT ON CEED TO N O R102 ROA DAD, PASS N	S MTHUNZINI T TO N2 ROAD, T 2 ROAD, TURN D, PASS ESHA	TURN LEF TURN LEF RIGHT C KA VILLA IGAAT, T	T ONTO R66 ROAD, ( T TO TUGELA PLAZA NTO R74 ROAD, TUR GE, PROCEED ONTC JRN LEFT ONTO M41	
12.4		FROM HL		VN, TURN O			.EFT ONTO N2 ROAD O MKHUZE TAXI RAN	
12.5		FROM HLU PONGOLA TURN LEF PROCEED CLEVELA	A, PIET RETIE T ONTO R29 O AND PASS ( ND, TURN LE	VN, TURN RI F, PROCEEL ROAD, TUR GERMISTON FT ONTO RIS	D ONTO R29 R0 N RIGHT ONTO , TURN LEFT O	DAD, PAS N17 RO NTO N3 I TURN RI(	S EMELO, BETHAL, K AD, PASS SPRINGS, I ROAD, TURN LEFT OI GHT ONTO DEVILLIEF	N2 ROAD, PASS MKUZE, KINROSS, LEANDRA, BRAKPAN TOLL PLAZA, NTO N17 ROAD PASS RS STREET, LEFT ONTO
12.6		FROM NH P475 PAS NGANWIN	S ZIBAYENI T II ONTO R22 I	IC P451 ROA RIBAL, NGO ROAD PASS	AD PASS TEBH DINI AREA ANI SIMOLO AREA	D PASS Z	IFUNDENI MACABUZ	A MATHONGA TURN ONTO ELA AND TURN LEFT AT ER AND CROSS N2 ROAD N.

		<b>transport</b> Department: Transport Province of KwaZulu-Natal	GAZETTE LGKZNG29-2018- OCT REGION: ALL
12.7	7.HLUHLU	IWE TAXI RANK TO HLABISA	
	CROSS N ZIEUNDEI TURN LEF WELA RIV	UHLUWE TAXI RANK TURN RIGHT TO PROCEED TO R22 ROAD PASS 2 ROAD PASS TREE LODGE KWASIMOLO AND TURN RIGHT ONTO P4 NI SCHOOL NGOODINI AREA, EZIBAYENI TRIBAL, PASS KWESAMATH T ONTO P475 PASS NHLWATHI CLINIC, PROCEED AND PASS SOKES (ER AND INZIMANENI RIVER PROCEED PASS HLABISA HOSPITAL TO THE SAME ROUTE.	175 ROAD PASS ONGA, KWATEBA AND SIMBONE STORE CROSS
12.8	8.HLUHLU	IWE TAXI RANK TO NONGOMA TAXI RANK	
	LODGE TU MTHWAD ROAD PA	UHLUWE TURN RIGHT TO R22 ROAD PASS MKONGE FARM AND CRC JRN RIGHT ONTO P475 ROAD PASS ZIFUNDENI NGODINI AREA ZIBA LANA STORE, EVUKANE AREA CROSS IWELA RIVER AND PROCEED SS MVULAZI AREA, BHEKUMTHETHWA, IMONA RIVER TO NONGOMA AME ROUTE.	YENI TRIBAL, TURN RIGHT ONTO R618
12.9	9.HLUHLU	IWE TO MBAZWANE TAXI RANK	
	PROCEEL	UHLUWE TAXI RANK TURN LEFT ONTO R22 ROAD PASS HLUHLUWE O ONTO R22 ROAD. PASS FALSE BAY, KWAKAAS, MDUKU, AND MNQ IVER PROCEED ONTO R22 ROAD TO MBAZWANE TAXI RANK AND RI	OBOKAZI PASS LOWER
12.10	10.MNQO	BOKAZI TO HLUHLUWE TAXI RANK	
	MAKHASA	IQOBOKAZI INTO R22 ROAD PASS KWAGIBA SCHOOL, EMADOLWENI A TRIBAL, PROCEED AND PASS ISIBHIAYI RIVER, KWAKAAS FARM, FA ID RETURN TO THE SAME ROUTE.	
12.11	11. NOMP	ONDO TO HLUHLUWE TAXI RANK	
	MAZINYW	MPONDO STORE ONTO D856 PASS NCEMANE TURN ONTO R22 ROA ENI, KWABHEJANE, MGANWINI, KWASIMOLO AND CROSS UM ZINEN ND CROSS N2 ROAD MKONGE FARM TO HLUHLUWE AND RETURN T	E RIVER PASS TREE

			<b>transport</b> Department: Transport Province of KwaZulu-Natal			GAZETTE LGKZNG29-2018- OCT REGION: ALL
1)	Ар	plication N	lumber: APP0104502	2)	Gazette Number: LG	KZNG29-2018-OCT
3)	ĪD	NO. 80071	N NGCOBO 45365083 UMGAI TAXI OWNERS ASSOCIATION	4)	Applicant Address: P O BOX 1128 UMZINTO 4200	
5)		isting Lice NO. 52050	nce Holder: MA NGWABE 95424081	6)	Existing Licence Hol P O BOX 11390 UMZINTO UMZINTO KWA-ZULU NATAL 4200	lder Address:
7)		<b>pe of appli</b> PERATING	cation: DECEASED TRANSFER AND NEW LICENCE	8)	Operating Licence N	umber: LKNKZN0113374
9)	Ve	hicle Type	: MINIBUS TAXI	10)	1 X 9-16 (SEATED) +	0 (STANDING)
11)	Re	gion: UGU	-OGWINI			
12.1		ROUTE 1:				
			ai Rank, into Road D492, into road P245, into along forward route in reverse.	Road	P 197, then proceed to	Umzinto taxi Rank.Offload
12.2		ROUTE 2:				
			ti Rank into D492, join road P197, drop off only f only, proceed along M4 to Warwick Avenue i verse.			
12.3			ki rank into D492, join road P245, into R612, dr Offload, load and return along forward route ir			ly and proceed to Highflats

			<b>transport</b> Department: Transport Province of KwaZulu-Natal			GAZETTE LGKZNG29-2018- OCT REGION: ALL
1)	Ар	plication N	lumber: APP0104511	2)	Gazette Number: LG	KZNG29-2018-OCT
3)	ΙD	NO. 69092 sociation:	N MASITENG 05812080 UNIVERSITY PARK LONG DISTANCE TAXI	4)	Applicant Address: 58 RIDGE ROAD SEAVIEW DURBAN KWA-ZULU NATAL 4001	
5)	5) Existing Licence Holder: PN KANYILE ID NO. 4907135635086		6)	Existing Licence Hol 58 BRIGE ROAD SEA VIEW DURBAN KWA-ZULU NATAL 4000	der Address:	
7)	Ту	pe of appli	cation: NORMAL TRANSFER	8)	Operating Licence No LGKZN1303000231	umber:
9)	Ve	hicle Type	: MINIBUS	10)	1 X 15 (SEATED) + 0	(STANDING)
11)	Re	gion: DUR	BAN CENTRAL			
12.	I	FROM UN	TO BERGVILLE. IIVERSITY PARK, LEFT WARWICK AVENUE ON STRAIGHT TO BERGVILLE, WEST STRE			
12.2		WARWICH RAMP TO	IVERSITY PARK TAXI RANK NO. 233 IN DU ( AVENUE, TURN LEFT TO CANNONGATE F DOKODWENI ON R66, TURN LEFT TO MEL T TO NKANDLA ON R226, TURN LEFT TO P	road, Moth	RIGHT N3, RIGHT TO I ON R34, TURN TO RE	N2 STANGER, OFF 58 AND PROCEED
	OUTBOUND RETURN TO DURBAN, PASS MELMOTH, ESHOWE, PROCEED ON R66 TOWARDS DOKODWENI, T RIGHT TO R102, PASS MANDENI, STANGER, DROPPING OFF PASSENGERS, BACK TO R66,TURN TO N2, TURN LEFT P445, RIGHT TO M4, PASS BALLITO TOWARDS DURBAN NORTH, GO THROUO TO STANGER STREET INTO PRINCE ALFRED STREET, TURN RIGHT TO ORDINANCE ROAD, PRO TO LEOPOLD STREET, LEFT TO MARKET ROAD, RIGHT INTO A SERVICE ROAD BEHIND ENGLISH MARKET, RIGHT AGAIN INTO SERVICE ROAD, INTO UNIVERSITY AVENUE, TURN RIGHT INTO UNIVERSITY PARK TAXI RANK IN DURBAN				CK TO R66,TURN RIGHT RTH, GO THROUGH M4 ANCE ROAD, PROCEED BEHIND ENGLISH	
12.:	3	WARWICH RAMP TO	IVERSITY PARK TAXI RANK NO. 233 IN DUI ( AVENUE, TURN LEFT TO CANNONGATE F DOKODWENI ON R66, TURN LEFT TO MEL ) TO NQUTU, OFFLOAD AT NQUTU TAXI R4	ROAD, MOTH	RIGHT N3, RIGHT TO I ON R34, TURN LEFT	N2 STANGER, OFF
		R66 TOW/ PASSENG BALLITO T STREET, T ROAD, RIG	ND FO DURBAN, PASS MELMOTH AND ESHOW ARDS DOKODWENI, TURN RIGHT TO R102, ERS, BACK TO R66, TURN RIGHT TO N2, P FOWARDS DURBAN NORTH, GO THROUGH TURN RIGHT TO ORDINANCE ROAD, PROC GHT INTO A SERVICE ROAD, BEHIND ENGI VERSITY AVENUE, TURN RIGHT INTO UNIV	PASS ROCE M4 T EED LISH M	S MANDENI, STANGER EED AND TURN LEFT F O STANGER STREET TO LEOPOLD STREET MARKET, RIGHT AGAIN	R, MAY DROP OFF 2445, RIGHT M4, PASS INTO PRINCE ALFRED , TURN LEFT TO MARKET INTO A SERVICE ROAD



	24			
2		transport Department:		GAZETTE
2		Transport		LGKZNG29-2018- OCT
	ALSO ALLE SUIT	Province of KwaZulu-Natal		REGION: ALL
1)	Application	Number: APP0104514	2)	Gazette Number: LGKZNG29-2018-OCT
3)	ID NO. 69092	N MASITENG 205812080 BEREA LONG DISTANCE T.O.A	4)	Applicant Address: 58 BRIDGE ROAD SEAVIEW DURBAN KWA-ZULU NATAL 4001
5)	Existing Lice ID NO. 4907	ence Holder: PN KANYILE 135635086	6)	Existing Licence Holder Address: 58 BRIGE ROAD SEA VIEW DURBAN KWA-ZULU NATAL 4000
7)	Type of appl	ication: NORMAL TRANSFER	8)	<b>Operating Licence Number:</b> LGKZN1303000067
9)	Vehicle Type		10)	1 X 15 (SEATED) + 0 (STANDING)
11)				
12.1	INTO BRO N2, JOIN NO PICKI OUTBOU FROM AF JOINING	DAD STREET, RIGHT INTO SMITH STREE R56, TURN RIGHT TO WIMPY AND BACK NG UP OF PASSENGERS ALONG THE W/ ND PROVED TAXI RANK IN MOUNT AYLIFF, J	Ť, LEFT TO JOIN AY JOIN N2	RE LANE), RIGHT INTO WEST STREET, RIGHT INTO M4 / SOUTHERN FREEWAY, LEFT INTO I N2, PROCEED TO MOUNT AYLIFF. TOWARDS WIMPY, JOIN R56 AND INTO N2, PPROVED TAXI RANK IN BROOK STREET
12.2	STREET, FREEWA FRERE, C NO PICKI OUTBOU FROM AF MTATA, II	QUMBU, TSOLO JUNCTION INTO MTATA, NG UP OF PASSENGERS ALONG THE W/ ND PPROVED TAXI RANK IN EAST LONDON, F NTO MT. FRERE, INTO AYLIFF AND JOIN	TO SMITH TO WIN IDUTYW AY PASSING N2 TOW	H STREET, LEFT INTO M4 / SOUTHERN IPY AND JOIN N2, PASSING MT. AYLIFF, MT.
12.3	FROM AF STREET, FREEWA MT. AYLII LONDON	=É, MT. FRERE, QUMBU, TSOLO JUNCTIC INTO PORT ELIZABETH ND	o smith Turn Rig On Into	H STREET, LEFT INTO M4 / SOUTHERN GHT TO WIMPY AND JOIN N2, PROCEED TO MTATA, IDUTYWA, BUTTERWORTH, EAST
	IDUTYWA INTO N2 LANE, DII	JOINING SOUTHERN FREEWAY (M4) AND RECT AND RETURN	LIFF AN PROCE	D JOIN N2, TOWARDS WIMPY, JOIN R56 AND EED TO APPROVED TAXI RANK IN THEATRE
12.4	INTO BRONZ, JOIN	DAD STREET, RIGHT INTO SMITH STREE R56, TURN RIGHT TO WIMPY, JOIN N2, P N, MTATA, JOIN R61 TO ENGCOBO VIA C	T, LEFT ASSING	RE LANE), RIGHT INTO WEST STREET, RIGHT INTO M4 / SOUTHERN FREEWAY, LEFT INTO MT. AYLIFF, MT. FRERE, QUMBU, TSOLO .BA, JOIN N6, QUEENSTOWN INTO
	MTATA, I INTO N2	PROVED TAXI RANK IN BLOEMFONTEIN NTO MT. FRERE, PROCEED TO MT. AYLIF	FF AND .	QUEENSTOWN, JOIN N6, THEN JOIN R61, INTO JOIN N2, TOWARDS WIMPY, JOIN R56 AND EED TO APPROVED TAXI RANK IN BROOK

-	<b>29</b> 46	
	transport	GAZETTE
Sh	Department: Transport	LGKZNG29-2018- OCT
- Cilling and	Province of KwaZulu-Natal	REGION: ALL
12.5	FROM APPROVED TAXI RANK IN BROOK STREET (THEATRE LA INTO BROAD STREET, RIGHT INTO SMITH STREET, LEFT INTO LEFT INTO N2, JOIN R56 INTO HOPE STREET, TURN RIGHT INT	M4 / JOINING SOUTHERN FREEWAY,
	FROM APPROVED TAXI RANK IN KOKSTAD, INTO DOWER STREINTO SOUTHERN FREEWAY (M4) AND PROCEED TO APPROVE (THEATRE LANE), DIRECT AND RETURN.	
12.6	FROM APPROVED TAXI RANK IN BROOK STREET, LEFT INTO T STREET, RIGHT INTO BROAD STREET, RIGHT INTO VICTORIA E AGAIN JOINING R56, RIGHT TO WIMPY, PROCEED TO KOKSTAI TAXI RANK	EMBANKMENT, LEFT M4, LEFT INTO N2
	FROM APPROVED TAXI RANK IN MATATIELE, PROCEED TO KO TOWARDS WIMPY, JOIN R56 AND INTO N2 JOINING SOUTHERN APPROVED TAXI RANK AT THEATRE LANE, DIRECT AND RETU	FREEWAY (M4) AND PROCEED TO
12.7	FROM APPROVED TAXI RANK IN BROOK STREET (THEATRE LA INTO BROAD STREET, RIGHT INTO SMITH STREET, LEFT INTO N2, JOIN R56, TURN RIGHT TO WIMPY AND JOIN N2, PROCEED	M4 / SOUTHERN FREEWAY, LEFT INTO
	FROM APPROVED TAXI RANK IN MOUNT FRERE, JOIN N2 TOW JOINING SOUTHERN FREEWAY (M4) AND PROCEED TO APPRO (THEATRE LANE), DIRECT AND RETURN	OVED TAXI RANK IN BROOK STREET
12.8	FROM APPROVED TAXI RANK IN BROOK STREET (THEATRE LA INTO BROAD STREET, RIGHT INTO SMITH STREET, LEFT INTO N2, JOIN R56, TURN RIGHT TO WIMPY, JOIN N2, PASSING MT. A JUNCTION INTO MTATA, IDUTYWA, BUTTERWORTH.	M4 / SOUTHERN FREEWAY, LEFT INTO
	FROM APPROVED TAXI RANK IN BUTTERWORTH, INTO INDUTY JOIN N2, TOWARDS WIMPY, JOIN R56 AND INTO N2 JOINING SO TO APPROVED TAXI RANK IN BROOK STREET (THEATRE LANE	OUTHERN FREEWAY (M4) AND PROCEED
12.9	INBOUND FROM APPROVED TAXI RANK IN BROOK STREET, LEFT INTO T STREET, RIGHT INTO BROAD STREET, RIGHT INTO SMITH STR FREEWAY, LEFT INTO N2, TURN RIGHT TO WIMPY, INTO N2, PF QUMBU, TSOLO JUNCTION INTO MTATA, IDUTYWA, BUTTERWO KING WILLIAMSTOWN	EET, LEFT INTO M4 / SOUTHERN ROCEED TO MT. AYLIFF, MT. FRERE,
	OUTBOUND FROM APPROVED TAXI RANK IN KING WILLIAMSTOWN, INTO K PROCEED TO MT. FRERE, AND INTO MT. AYLIFF, JOIN N2, TOW JOINING SOUTHERN FREEWAY (M4) AND PROCEED TO APPRO DIRECT AND RETURN	ARDS WIMPY, JOIN R56 AND INTO N2
12.10	12. DURBAN TO QUMBU.	
	FROM BEREA RANK, JOIN WEST STREET, TURN TO BROAD ST SOUTH COAST N2, STRAIGHT TO PORT SHEPSTONE FREEWA MOUNT AYLIFF, MOUNT FRERE AND ENTER QUMBU TAXI RAN	Y, JOIN KOKSTAD ROAD, TURN LEFT
12.11	1. FROM DURBAN TO UMTATA.	
	INBOUND: FROM APPROVED TAXI RANK IN BROOK STREET (TI STREET, RIGHT INTO BROAD STREET, RIGHT INTO SMITH STR FREEWAY, LEFT INTO N2, JOIN R56, TURN RIGHT TO WIMPY AI MOUNT FRERE, QUMBU, TSOLO JUNCTION INTO BRIDGE ROAI	EET, LEFT INTO M4, JOINING SOUTHERN ND JOIN N2, PASSING MOUNT AYLIFF,
	NO PICKING OF PASSENGERS ALONG THE WAY	
	OUTBOUND: FROM APPROVED TAXI RANK IN UMTATA, JOIN N INTO DURBAN JOINING SOUTHERN FREEWAY (M4) AND PROC BROOK STREET (THEATRE LANE), DIRECT AND RETURN.	

	<b>transport</b> Department:         Transport         Province of KwaZulu-Natal	GAZETTE LGKZNG29-2018- OCT REGION: ALL
12.12	6. FROM DURBAN TO MOUNT FLETCHER.	
	INBOUND: FROM APPROVED TAXI RANK IN BROOK S STREET, LEFT INTO RUSSELL STREET, LEFT JOIN N RICHMOND PASS IXOPO, UMZIMKULU, RIGHT TO WIN FLETCHER	(PIETERMARITZBURG FREEWAY), JOIN R56,
	NO PICKING UP OF PASSENGERS ALONG THE WAY	
	OUTBOUND: FROM APPROVED TAXI RANK IN MOUNT INTO UMZIMKULU, INTO IXOPO TOWARDS RICHMON AND PROCEED TOWARDS APPROVED TAXI RANK IN	D, JOIN R56 AND INTO N3, INTO RUSSELL STREET
12.13	13. DURBAN TO TSOLO.	
	FROM BEREA RANK, JOIN WEST STREET TURN TO B SOUTH COAST N2, STRAIGHT TO PORT SHEPSTONE PASS MOUNT ALYIFF, MOUNT FRERE, QUMBU AND E	FREEWAY, JOIN KOKSTAD ROAD, TURN LEFT

			<b>transport</b> Department: Transport Province of KwaZulu-Natal		GAZETTE LGKZNG29-2018- OCT REGION: ALL
1)	Applic	cation N	Number: APP0104312	2)	Gazette Number: LGKZNG29-2018-OCT
3)	ID NO	. 83102	E BIYASE 30554086 NOT AVAILABLE	4)	Applicant Address: PRIVATE BAG X501 IXOPO 3276
5)			nce Holder: NOT APPLICABLE APPLICABLE	6)	Existing Licence Holder Address: NOT APPLICABLE
7)	Туре	of appli	cation: NEW OPERATING LICENCE	8)	Operating Licence Number: NOTAVAILABLE
9)	Vehic	le Type	: OTHER	10)	1 X 0 (SEATED)
11)	Regio	n: UMG	GUNGUNDLOVU		
12.1	I SC	HOLAF	S AND THEIR PERSONAL EFFECTS:		
	THE VEHICLE STARTS FROM ENJANE JOIN R612 PICK UP LEARNERS AT KWANOTHE THEN UP THE ROAD AND PASS SPHAPHEME HIGH SCHOOL KWADUMISA. GO BACK HOME AND PACK THEN AFTER SCHOOL FINISHES I GO AND PICK UP LEARNERS FROM THEIR SCHOOLS AND DROP THEM BACK THEIF STATIONS.				

		<b>transport</b> Department: Transport Province of KwaZulu-Natal			GAZETTE LGKZNG29-2018- OCT REGION: ALL
1)	Application N	Number: APP0104576	2)	Gazette Number: LG	KZNG29-2018-OCT
3)	Applicant: Z ID NO. 61020 Association: ASSOCIATIO	26223089 MLABA & MKHIZWANE TAXI	4)	Applicant Address: L1399 NKULULEKO KWADABEKA CLERMONT KWA-ZULU NATAL 3610	ROAD
5)	Existing Lice ID NO. NOT A	nce Holder: NOT APPLICABLE APPLICABLE	6)	Existing Licence Ho NOT APPLICABLE	lder Address:
7)	Type of appli	cation: NEW OPERATING LICENCE	8)	Operating Licence N	lumber: NOTAVAILABLE
9)	Vehicle Type	: MINIBUS	10)	1 X 15 (SEATED) + 0	(STANDING)
11)	Region: DUR	BAN WEST			
12.1	NO 9 TAX	I RANK TO PINETOWN.			
	HILL, HILL MAIN ROA	XI RANK ON D1002, TURN RIGHT D1002 CREST, TURN LEFT M13, PASS GILLITS AD, TURN RIGHT ANDERSON ROAD, TUP D RETURN TO NO. 9 ON THE SAME ROU	, MAYTIN RN LEFT	IE STORES, FIELDS H	HILL, TURN LEFT OLD
12.2	TURN AR RIGHT P2	XI RANK ON D1002, TURN LEFT D1002, T OUND AT CATO RIDGE ABATTOIR, PRO( 45, TURN RIGHT P385, TURN LEFT N3, T IRN LEFT STANFIELD LANE, TURN RIGH E ROUTE.	CEED ON TURN LEI	NEDDY HAGEN DRIVE	E, TURN LEFT P1-3 TÚRN FURN RIGHT ANDERSON

		transport         Department:         Transport         Province of KwaZulu-Natal		GAZETTE LGKZNG29-2018- OCT REGION: ALL
1)	Application	Number: APP0104577	2)	Gazette Number: LGKZNG29-2018-OCT
3)	ID NO. 6312	1: MLABA & MKHIZWANE TAXI	4)	Applicant Address: PO BOX 3425 CATO RIDGE 3680
5)		Cence Holder: NOT APPLICABLE APPLICABLE	6)	Existing Licence Holder Address: NOT APPLICABLE
7)	Type of ap	Dication: NEW OPERATING LICENCE	8)	Operating Licence Number: NOTAVAILABLE
9)	Vehicle Typ	e: MINIBUS	10)	1 X 15 (SEATED) + 0 (STANDING)
11)	Region: DL	RBAN WEST		
12.1	NO 9 TA	XI RANK TO PINETOWN.		
	HILL, HI MAIN RO	LLCREST, TURN LEFT M13, PASS GILLIT	S, MAYTIN JRN LEFT	NG D1004, TURN LEFT R103 PASS BOTHAS //E STORES, FIELDS HILL, TURN LEFT OLD STANFIELD LANE TURN HILL STREET TAXI
12.2	TURN A RIGHT F ROAD, 1	ROUND AT CATO RIDGE ABATTOIR, PRO 245, TURN RIGHT P385, TURN LEFT N3,	DCEED ON TURN LEI	FT P423, TURN LEFT EDDY HAGEN DRIVE, I EDDY HAGEN DRIVE, TURN LEFT P1-3 TURN FT OLD MAIN ROAD, TURN RIGHT ANDERSON TREET TAXI RANK AND RETURN TO NO. 9 ON

		<b>transport</b> Department: Transport <b>Province of KwaZulu-Natal</b>		GAZETTE LGKZNG29-2018- OCT REGION: ALL	
1)	Application N	Number: APP0104578	2)	Gazette Number: LGKZNG29-2018-OCT	
3)	Applicant: Cl ID NO. 63080 Association: ASSOCIATIO	35836080 MLABA & MKHIZWANE TAXI	4)	Applicant Address: P.O.BOX 406 CLERMONT KWAZULU-NATAL	
				3610	
5)	Existing Lice ID NO. NOT A	ence Holder: NOT APPLICABLE APPLICABLE	6)	Existing Licence Holder Address: NOT APPLICABLE	
7)	Type of appli	ication: NEW OPERATING LICENCE	8)	Operating Licence Number: NOTAVAILABLE	Ξ
9)	Vehicle Type	: MINIBUS	10)	1 X 13 (SEATED) + 0 (STANDING)	
11)	Region: DUR	BAN WEST			
12.1	NO 9 TAX	I RANK TO PINETOWN.			
	HILL, HILL MAIN ROA	CREST, TURN LEFT M13, PASS GILLITS	6, MAYTIN RN LEFT	NG D1004, TURN LEFT R103 PASS BOTHAS ME STORES, FIELDS HILL, TURN LEFT OLD STANFIELD LANE TURN HILL STREET TAXI	
12.2	TURN AR RIGHT P2	OUND AT CATO RIĎGE ABATTOIR, PRÓ 45, TURN RIGHT P385, TURN LEFT N3, T JRN LEFT STANFIELD LANE, TURN RIGH	CEED ON TURN LEF	FT P423, TURN LEFT EDDY HAGEN DRIVE, N EDDY HAGEN DRIVE, TURN LEFT P1-3 TUR FT OLD MAIN ROAD, TURN RIGHT ANDERSO TREET TAXI RANK AND RETURN TO NO. 9 O	N

		<b>transport</b> Department: Transport <b>Province of KwaZulu-Natal</b>		GAZETTE LGKZNG29-2018- OCT REGION: ALL
1)	Application	Number: APP0104579	2)	Gazette Number: LGKZNG29-2018-OCT
3)	Applicant: W ID NO. 63120 Association ASSOCIATIO	)45783084 : MLABA & MKHIZWANE TAXI	4)	Applicant Address: PO BOX 3425 CATO RIDGE 3680
5)		ence Holder: NOT APPLICABLE APPLICABLE	6)	Existing Licence Holder Address: NOT APPLICABLE
7)	Type of app	ication: NEW OPERATING LICENCE	8)	Operating Licence Number: NOTAVAILABLE
9)	Vehicle Type	e: MINIBUS	10)	1 X 15 (SEATED) + 0 (STANDING)
11)	Region: DUF	RBAN WEST		
12.1	NO 9 TAX	I RANK TO PINETOWN.		
	HILL, HIL MAIN RO	LCREST, TURN LEFT M13, PASS GILLITS	S, MAYTIN JRN LEFT	NG D1004, TURN LEFT R103 PASS BOTHAS //E STORES, FIELDS HILL, TURN LEFT OLD STANFIELD LANE TURN HILL STREET TAXI
12.2	TURN AR RIGHT P2 ROAD, TI	OUND AT CATO RIDGE ABATTOIR, PRO 245, TURN RIGHT P385, TURN LEFT N3,	DCEED ON TURN LEI	FT P423, TURN LEFT EDDY HAGEN DRIVE, I EDDY HAGEN DRIVE, TURN LEFT P1-3 TURN FT OLD MAIN ROAD, TURN RIGHT ANDERSON TREET TAXI RANK AND RETURN TO NO. 9 ON

		<b>transport</b> Department: Transport Province of KwaZulu-Natal			GAZETTE LGKZNG29-2018- OCT REGION: ALL
1)	Application N	Number: APP0104584	2)	Gazette Number: LG	KZNG29-2018-OCT
3)	Applicant: BS ID NO. 69040 Association: ASSOCIATIO	46225089 MLABA & MKHIZWANE TAXI	4)	Applicant Address: P O BOX 160 CAMPERDOWN KWA-ZULU NATAL 3720	
5)	Existing Lice ID NO. NOT A	nce Holder: NOT APPLICABLE APPLICABLE	6)	Existing Licence Ho NOT APPLICABLE	lder Address:
7)	Type of appli	cation: NEW OPERATING LICENCE	8)	Operating Licence N	lumber: NOTAVAILABLE
9)	Vehicle Type	: MINIBUS	10)	1 X 15 (SEATED) + 0	(STANDING)
11)	Region: DUR	BAN WEST			
12.1	NO 9 TAX	I RANK TO PINETOWN.			
	HILL, HILL MAIN ROA	XI RANK ON D1002, TURN RIGHT D1002 CREST, TURN LEFT M13, PASS GILLIT AD, TURN RIGHT ANDERSON ROAD, TU D RETURN TO NO. 9 ON THE SAME RO	S, MAYTIN JRN LEFT	IE STORES, FIELDS H	HILL, TURN LEFT OLD
12.2	TURN AR RIGHT P2	XI RANK ON D1002, TURN LEFT D1002, OUND AT CATO RIDGE ABATTOIR, PRC 45, TURN RIGHT P385, TURN LEFT N3, IRN LEFT STANFIELD LANE, TURN RIGI E ROUTE.	OCEED ON TURN LEF	I EDDY HAGEN DRIVE	E, TURN LEFT P1-3 TÚRN FURN RIGHT ANDERSON

		<b>transport</b> Department: Transport Province of KwaZulu-Natal		GAZETTE LGKZNG29-2018- OCT REGION: ALL
1)	Application I	Number: APP0104585	2)	Gazette Number: LGKZNG29-2018-OCT
3)	Applicant: SI ID NO. 69040 Association: ASSOCIATIO	46225089 MLABA & MKHIZWANE TAXI	4)	Applicant Address: P O BOX 160 CAMPERDOWN KWA-ZULU NATAL 3720
5)	Existing Lice ID NO. NOT /	ence Holder: NOT APPLICABLE APPLICABLE	6)	Existing Licence Holder Address: NOT APPLICABLE
7)	Type of appl	ication: NEW OPERATING LICENCE	8)	Operating Licence Number: NOTAVAILABLE
9)	Vehicle Type	: MINIBUS	10)	1 X 15 (SEATED) + 0 (STANDING)
11)	Region: DUR	RBAN WEST		
12.1	NO 9 TAX	I RANK TO PINETOWN.		
	HILL, HILL MAIN RO	CREST, TURN LEFT M13, PASS GILLIT	'S, MAYTIN JRN LEFT	NG D1004, TURN LEFT R103 PASS BOTHAS /E STORES, FIELDS HILL, TURN LEFT OLD STANFIELD LANE TURN HILL STREET TAXI
12.2	TURN AR RIGHT P2 ROAD, TU	OUND AT CATO RIDGE ABATTOIR, PRO 45, TURN RIGHT P385, TURN LEFT N3,	OCEED ON TURN LEI	FT P423, TURN LEFT EDDY HAGEN DRIVE, I EDDY HAGEN DRIVE, TURN LEFT P1-3 TURN FT OLD MAIN ROAD, TURN RIGHT ANDERSON TREET TAXI RANK AND RETURN TO NO. 9 ON

		<b>transport</b> Department: Transport <b>Province of KwaZulu-Natal</b>			GAZETTE LGKZNG29-2018- OCT REGION: ALL
1)	Application I	Number: APP0104586	2)	Gazette Number: LGK	ZNG29-2018-OCT
3)	Applicant: F. ID NO. 62061 Association: ASSOCIATIO	25645082 MLABA & MKHIZWANE TAXI	4)	Applicant Address: PO BOX 115 INCHANGA KWA-ZULU NATAL 3670	
5)	Existing Lice ID NO. NOT A	ence Holder: NOT APPLICABLE APPLICABLE	6)	Existing Licence Hold NOT APPLICABLE	der Address:
7)	Type of appl	ication: NEW OPERATING LICENCE	8)	Operating Licence Nu	Imber: NOTAVAILABLE
9)	Vehicle Type	: MINIBUS	10)	1 X 15 (SEATED) + 0 (	STANDING)
11)	Region: DUR	BAN WEST			
12.1	NO 9 TAX	I RANK TO PINETOWN.			
	HILL, HILL MAIN RO	XI RANK ON D1002, TURN RIGHT D1002 CREST, TURN LEFT M13, PASS GILLITS AD, TURN RIGHT ANDERSON ROAD, TU D RETURN TO NO. 9 ON THE SAME ROU	6, MAYTIN RN LEFT	IE STORES, FIELDS H	ILL, TURN LEFT OLD
12.2	TURN AR RIGHT P2 ROAD, TU	XI RANK ON D1002, TURN LEFT D1002, OUND AT CATO RIDGE ABATTOIR, PRO 45, TURN RIGHT P385, TURN LEFT N3, JRN LEFT STANFIELD LANE, TURN RIGH E ROUTE.	CEED ON	I EDDY HAGEN DRIVE	, TURN LEFT P1-3 TÚRN URN RIGHT ANDERSON

		<b>transport</b> Department: Transport Province of KwaZulu-Natal			GAZETTE LGKZNG29-2018- OCT REGION: ALL
1)	Application N	Number: APP0104588	2)	Gazette Number: LGP	KZNG29-2018-OCT
3)	Applicant: BI ID NO. 84030 Association:		4)	Applicant Address: 25 SWORDFISH ROA NEWLANDS EAST 4037	D
5)	Existing Lice ID NO. 70080	nce Holder: MC HAYWARD 50240080	6)	Existing Licence Hole 22 GARBUTT ROAD SHERWOOD DURBAN KWA-ZULU NATAL 4091	der Address:
7)	Type of appli	cation: NORMAL TRANSFER	8)	Operating Licence No LGKZN1303000856	umber:
9)	Vehicle Type	: MINIBUS	10)	1 X 15 (SEATED) + 0	(STANDING)
11)	Region: DUR	BAN CENTRAL			
12.1	SOLDIER STREET, CONNON BRICKFIE CHRISTIA ROAD, TL ALONG A ELECTRC ALONG A COPLEY I STANLEY ROAD, TL LEFT ALC DUTCH R ROAD, LE AND PRO AND DRO	TO SYDENHAM AND RETURN.FROM APPRO S WAY, RIGHT INTO PINE STREET, RIGHT I INTO MARKET ROAD, RIGHT INTO SMITH S GATE ROAD, INTO WESTERN FREEWAY (N LD ROAD OFF-RAMP, INTO GARTH ROAD, N CENTRE, TURNING RIGHT INTO WATERI IRNING RIGHT INTO STANLEY COPLEY DR LPINE INTO INTERSITE AVENUE, THEN LEF IN ROAD, INTO ROYAL PALM, RIGHT INTO I LPINE TURNING RIGHT INTO STANLEY COF DRIVE, NEAR KING GEORGE HOSPITAL'S M COPLEY DRIVE, OUTSIDE KING GEORGE I IRN LEFT INTO ABREY ROAD, INTO SPARK ING RANDLES ROAD INTO WESTERN FREE OAD INTO ALICE STREET, RIGHT INTO GRI FT INTO FIELD STREET, RIGHT INTO PRING CEED TO THE END POINT ON SOLDIERS M PPED OFF AT THE TAXI STOPS PROVIDED TED FROM PICKING UP PASSENGERS ALO	NTO F iTREE 3), WI ALON FALL F IVE, T INTC NTER PLEY IAIN C HOSP S RO/ S	RUSSEL STREET, LEF T, RIGHT INTO WARW ESTBOUND, ALONG N G GARTH ROAD PASS ROAD, PROCEED STR URNING LEFT INTO AI D ILALA ROAD, INTO S SITE AVENUE, INTO A DRIVE, TO THE END P GATE, FROM THE STAF ITAL, PROCEED STRA AD, TURNING RIGHT II (N3), EASTBOUND, AL REET, TURNING LEFT WARD STREET, RIGH ANK 53A. NB: PASSEN AUTHORISED BY THE	T INTO LEOPOLD /ICK AVENUE, LEFT INTO 3, LEFT INTO SING JESUS DOME AIGHT INTO RANDLES LPINE ROAD, PROCEED SUPPLY ROAD LEFT INTO ALPINE ROAD PROCEED POINT ON STANLEY RTING POINT ON AIGHT INTO RIPPON NTO RANDLES ROAD, LONG THE N3, INTO OLD INTO COMMERCIAL IT INTO SOLDIERS WAY NGERS TO BE PICKED UP MUNICIPALITY.

		<b>transport</b> Department: Transport <b>Province of KwaZulu-Natal</b>		GAZETTE LGKZNG29-2018- OCT REGION: ALL
1)	Application N	lumber: APP0104589	2)	Gazette Number: LGKZNG29-2018-OCT
3)	Applicant: SI ID NO. 720712 Association:		4)	Applicant Address: 125 LINNET ROAD YELLOW WOOD PARK 4004
5)	Existing Lice ID NO. NOT A	nce Holder: NOT APPLICABLE PPLICABLE	6)	Existing Licence Holder Address: NOT APPLICABLE
7)	Type of appli	cation: NEW OPERATING LICENCE	8)	Operating Licence Number: LKNKZN0123596
9)	Vehicle Type:	: MINIBUS TAXI	10)	1 X 9-16 (SEATED) + 0 (STANDING)
11)	Region: GRE	ATER NORTH		

		transport	GAZETTE
22		Department: Transport	LGKZNG29-2018- OCT
Caleson and	MIE SAULE	Province of KwaZulu-Natal	REGION: ALL
12.1	1. AMAOT	I TO DURBAN	
	Langalibal Road – (in	om any of the Inner Circle points/ranks (internal) on Road D403, (Mfeka's Kr ele School, left into MR93, into KwaMashu Highway (M25), into North Coas to Soldier's Way, right into Queen Street, right into Field Street and proceed (right into Leopold Street, right into Warwick Avenue, into Centenary Road a Rank).	t Road (R102), into Umgeni I to Soldier's Way Taxi
	1.2. ALTE	RNATIVE ROUTE	
	to the N3,	above route into KwaMashu Highway (M25), turn right into the on-ramp to th along the N3, into Old Dutch Road, - (left into Centenary Road and proceed (into Alice Street, right into Soldier's Way, right into Soldier's Way Taxi Rank	to Centenary Road Taxi
	1.3. ALTE	RNATIVE ROUTE	
	left into the the off-ram	e (1) above, into KwaMashu Highway (M25), turn right into the on-ramp to th e off-ramp to Inanda Road (M21), into Sea Cow Lake Road, right into North np to Inanda Road (M21), along the off-ramp, left into Umgeni Road (M19), a 02), and proceed to Soldier's Way or Centenary Road Taxi Rank using route	Coast Road, or, turn left into along M19) – into Umgeni
	D403, or, f	Ohlange Cash and Carry on Westham Drive, along the Road leading to D40 follow the road which goes pass Ohlange High School on the South Side) – u Highway (M25), and along any of the routes detailed above.	
	RETURN I 1.5. DURB	ROUTE: BAN TO AMAOTI	
	KwaMashu	ier's Way Taxi Rank into Field Street, into Albert Street, into Umgeni Road, J Highway (M25), along M25, into Main Road 93, along MR93, turn right into ele School, and proceed to any of the Inner Circle Points or Informal Ranks	D403, along D403 passing
	RESTRIC	TED FROM PICKING UP AT KWA LANGALIBALELE SCHOOL ON THE FO TTING DOWN ON THE RETURN JOURNEY.	DRWARD JOURNEY AND
	1.6. ALTE	RNATIVE RETURN ROUTE	
	Road, into	ier's Way Taxi Rank into Field Street, left into Leopold Street, along Leopold the N3 Western Freeway, along the N3, left into the on-ramp to the N2, into up to KwaMashu Highway (MR25), into MR93, and continue as per the retur	N2, along the N2, left into
	1.7. RETU	RN ROUTE	
	Road, into	tenary Road Taxi Rank, right into Market Road, left into Alice Street, left into North Coast Road, into KwaMashu Highway (M25), into MR93 and continue ive Return Route 1 A.	
	1.8.ALTER	RNATIVE RETURN ROUTE	
	along the I	tenary Road Taxi Rank right into Market Road, right into Leopold Street, into N3, left into the on-ramp to the N2, into the N2, along the N2, left into the off N25), left into M25, into MR93 and continue as per Return Route 1 and Alter	-ramp to KwaMashu
12.2	ROUTE 3		
	АМАОТІ Т	O MOUNT EDGECOMBE	
	D403, past ramp to the	om any of the Inner Circle Points / Informal Ranks (Amaoti) on Road D403 (I sing Langalibalele School, turn left into Main Road 93, into KwaMashu High e N2, left along the N2, turn left into M41 off-ramp, left into Metropolitan Rou be, outside the Hotel and return.	way (M25), left into the on-

		<b>transport</b> Department: Transport Province of KwaZulu-Natal	GAZETTE LGKZNG29-2018- OCT REGION: ALL
12.3	ROUTE 4		
		I TO CROSS ROADS (KWAMASHU)	
	into KwaM	oti (Inner Circle Points), along D403 pass Langalibalele School, left into Ma ashu Highway (M25), turn left into the off-ramp to Malandela Road / MR93 along the same route.	in Road 93, along MR93, (Cross Roads) Taxi Rank
	RETURNI		
	_	ANNOTE 4	
	on-ramp to	Mashu Cross Roads Taxi Rank (corner of Malandela Road / MR93), into Ma o KwaMashu Highway (M25), into Main Road 93, along Main Road 93, turn angalibalele School and proceed to any of the Inner Circle Points / Informal	right into D403, along D403,
12.4	ROUTE 6		
	ΑΜΑΟΤΙ Τ	O VERULAM	
	Langalibal Provincial	oti (Inner Circle Points) (Zwelisha Informal Rank) Mfeka's Kraal, on Road D ele School, left into Main Road 92, along MR93 into KwaMashu Highway, le Road (R102), along R102, right into Wicks Street, turn left into Todd Street, an approved Taxi Rank on Ireland Street and return.	eft into the on-tamp to the
12.5	ROUTE 7 AMAOTI T	O UMHLANGA ROCKS	
	left joining Phoenix H Drive (M12	om any of the Inner Circle Points / Informal Ranks on Road D403 (Mfeka's H Westham Drive, left into Lenham Drive, right into Northern Drive, left into P ighway, turning right into the on-ramp to M41, along M41, left into the off-ra 2), left into Umhlanga Rocks Drive, along M12, turn right into Lighthouse Ro ed to an approved taxi rank on Tanager Way.	hoenix Highway, along mp to Umhlanga Rocks
	LENHAM I	TION: {NO PICKING UP OF PASSENGER ON THE FORWARD JOURNE` DRIVE UNTIL REACHING THE TAXI RANK ON TANAGER WAY AND NO JOURNEY UNTIL REACHING LENHAM DRIVE}	

		transport			GAZETTE
9		Department: Transport			LGKZNG29-2018-
-	AND THE REAL PROPERTY OF	Province of KwaZulu-Natal			OCT REGION: ALL
4	Application			Gazette Number: LG	
1) 3)	Application i Applicant: M	Number: APP0104593	2) 4)	Applicant Address:	KZING29-2018-0C1
3)	ID NO. 77070	075724081	4)	1234 ZIQUBU ROAD	
	Association:	CHESTERVILLE WESTVILLE TA		CHESTERVILLE	
				4091	
5)		ence Holder: BX SITHOLE	6)	Existing Licence Ho	Ider Address:
	ID NO. 74102	95362085		512 HOUSE 8 CHESTERVILLE DU	RBAN
				KWA ZULU NATAL	
				KWA-ZULU NATAL 4001	
7)	Type of appl	ication: NORMAL TRANSFER	8)	Operating Licence N	lumber:
				LGKZN1303001178	
9)	Vehicle Type		10)	1 X 13 (SEATED) + 0	(STANDING)
11) 12.1		RBAN CENTRAL _ CONDITIONS:1. ON THE INWARD JOURNE			
12.1	MAY BE F	PICKED UP IN THE CBD AND ON THE RETU	RN JC	URNEY NO PASSENO	GERS MAY BE SET DOWN
		BD (TAKE CBD BEING BEREA STREET, ALI			
		ALIWAL STREET, RUSSEL STREET, LEOPO S AND LIKE) 2. PICKING UP OF PASSENGE			
		D TAXI ASSOCIATION AS CONTEMPLATED			
		D JOURNEY NO PASSENGERS MAY BE PIO OF WIGGINS AND NEW DUNBAR ROADS (I			
	ON THE F	RETURN JOURNEY NO PASSENGERS MAY	BE SE	ET DOWN ON THE SAI	ME STRECH OFROAD. 4.
		GERS MAY ONLY BE PICKED OR SET DOW K OR BUS STOPS MAY NOT BE USED. 5. E			
		ED WITHOUT WRITTEN PERMISSION OF T			
		D TO THE BOARD. 6. WITHOUT HAVING EN			
		DRS ON A COMMON ROUTE, AS CONTEMP (ING UP OR SETTING DOWN OF PASSENG)			
	OF SUCH	AGREEMENT MUST BE SUPPLIED TO THE	E BOAI	RD. 7. AT RANKS, WH	ETHER ON STREET OR
		EET, ONLY THE TAXIS THAT CAN BE ACCC			
		THE RANK, EXCESS VEHICLES MUST HOL RMITS OR LETTERS OF AUTHORITY MUST			
		AL AREAS, IN PARTICULAR MAJORTOWNS			
		IAL DESTINATIONS. 9. THE ALLOCATION C TO THE CONDITION THAT IT HAS BEEN A			
	THAT SU	CH ROUTE WILL BE INVALID SHOULD IT TF	RANSF	PIRE THAT THE ROUT	E OR PORTION THERE OF
	· · · ·	HAS CAUSED CONFLICT DUE TO IT HAVIN FORMATION SUPPLIED TO THE BOARD OF			
		RATING LICENCE MUST BE RETURNED TO			
		COVERED BY MOTOR VEHICLE INSURANCE	CE AS	WELL AS PERSONAL	LIABILITY INSURANCE
12.2	FROM CH	IESTERVILLE TO DURBAN			
		JOURNEY FROM CHERVILLE EXTENSION 3			
	-	TO NETLLETON ROAD, INTO WIGGINS ROF ROAD, INTO JAN SMUTS HIGHWAY, TURN	,		,
	TURN LEI	FT INTO BEREA ROAD NORTH, PROCEED	TO OL	D DUTCH ROAD, INTO	D ALICE STREET (RIGHT
		RKET ROAD OR RIGHT INTO A SRVICE ROA			
		IK AND RETURN AS FOLLOWS: FROM TOM FT INTO CANONGATE ROAD, PROCEED TH			
	LEFT INT	O BRICKFIELD ROAD OFF-RAMP, TURN LE	FT IN1	TO BRICKFIELD, TURN	N RIGHT INTO JAN SMUTS
		/, TURN LEFT INTO BELLAIR ROAD, TURN   CEED ALONG MAHLATHI TO CHESTERVILI			
	TAXI RAN				OLIVILLE LATENSION 5

	Carlos			
		transport		GAZETTE
4		Department:		LGKZNG29-2018-
		Transport Province of KwaZulu-N	atal	OCT
40.0				REGION: ALL
12.3	RANK).	ESTERVILLE TOWNSHI	P, CHESTERVILLE EXTENSION 1&2 TO DUR	BAN (TOMATOHALL TAXI
	INTO DEN ROAD, TU FRANCOI WARWICH STREET) STREET) MARKET	IIS SHEPSTONE ROAD, RN RIGHT INTO BOOTH S ROAD, TURN LEFT IN ( AVENUE, RIGHT INTO OR{ LEFT INTO WEST S TURN RIGHT INTO RUS	RVILLE, CHESTERVILLE EXTENSION 2, TUR INTO CHESTERVILLE EXTENSION 1, RETUF I ROAD, LEFT TO BELLAIR ROAD RIGHT INT TO UMBILO ROAD, TURN RIGHT INTO BERE ALICE STREET, RIGHT INTO SOLDIERS' WA TREET, TURN LEFT INTO ALIWAL STREET, SELL STREET, TURN LEFT INTO LEOPOLD VICE ROAD BEHIND THE ENGLISH MARKET S.	RN ALONG DENI SHEPTONE O UMBILO RIGHT INTO A ROAD (LEFT INTO AY, RIGHT INTO PINE TURN LEFT INTO PINE STREET, LEFT INTO
	RETURN.			
	INTO SYD BOOTH R ALONG D	NEY ROAD, TURN RIGH OAD, TURN LEFT INTO I ENIS SHEPSTONE ROAI	ATO HALL TAXI RANK) TURN LEFT INTO WE IT INTO FRANCOIS ROAD, LEFT INTO BELL/ DENIS SHEPSTONE INTO CHESTERVILLE E D, INTO NGWENYA ROAD, TURN LEFT INTO ID PROCEED TO CHESTERVILLE TOWNSHI	AIR ROAD RIGHT INTO XTENSION AND RETURN A ROAD LEADING TO
	NB: NO P	ASSENGERS TO BE PIC	KED ALONG WEST STREET.	
12.4	3 B: FRO	M CHESTERVILLE EXTE	NSION 1, 2 & 3 TO INKOSI ALBERT LUTHUL	I(CATO MANOR) HOSPITAL.
	CHESTER CHESTER RIGHT IN	VILLE EXTENSION 2 IN VILLE EXTENSION 1, RE	TERVILLE EXTENSION 3 INTO CHESTERVIL TO NGWENYA ROAD , INTO DENNIS SHEPS ETURN ALONG DENNIS SHEPSTONE, TURN RANK ON BELLAIR ROAD OPPOSITE INKOS	TONE ROAD, INTO I RIGHT INTO BOOTH ROAD,
	RETURN			
	HOSPITAI ROAD INT ROAD, LE	., RIGHT INTO BELLAIR O CHESTERVILLE EXTE	IR ROAD OPPOSITE INKOSI ALBERT LUTHU ROAD, LEFT INTO BOOTH ROAD, LEFT INTO ENSION RETURN ALONG DENNIS SHEPSTO 3 TO CHESTERVILLE EXTENSION 2 INTO CI ENSION 3 TAXI RANK.	O DENNIS SHEPSTONE NE ROAD INTO NGWENYA
12.5	EXTENSIO	ON 2 INTO NGWENYA RO ON 1 RETURN ALONG D ROAD TAXI RANK ON BE	N 3 INTO CHESTERVILLE TOWNSHIP, INTO OAD, INTO DENNIS SHEPSTONE ROAD, INT ENNIS SHEPSTONE TURN RIGHT INTO BOC ELLAIR ROAD OPPOSITE INKOSI ALBERT LU	O CHESTERVILLE DTH ROAD, RIGHT INTO
	HOSPITAI ROAD INT ROAD, LE	., RIGHT INTO BELLAIR O CHESTERVILLE EXTE	IR ROAD OPPOSITE INKOSI ALBERT LUTHU ROAD, LEFT INTO BOOTH ROAD, LEFT INTO ENSION RETURN ALONG DENNIS SHEPSTC G TO CHESTERVILLE EXTENSION 2 INTO CI ENSION 3 TAXI RANK.	O DÈNNIS SHEPSTONE NE ROAD INTO NGWENYA

		<b>transport</b> Department: Transport <b>Province of KwaZulu-Natal</b>		GAZETTE LGKZNG29-2018- OCT REGION: ALL
1)	Application N	lumber: APP0104595	2)	Gazette Number: LGKZNG29-2018-OCT
3)	Applicant: SI ID NO. 72071 Association:		4) Ation	Applicant Address: E1106 DINGISWAYO ROAD KWA MASHU 4360
5)	Existing Lice ID NO. NOT A	nce Holder: NOT APPLICABLE APPLICABLE	6)	Existing Licence Holder Address: NOT APPLICABLE
7)	Type of appli	cation: NEW OPERATING LICEN	CE 8)	Operating Licence Number: LKNKZN0123593
9)	Vehicle Type	: MINIBUS TAXI	10)	1 X 9-16 (SEATED) + 0 (STANDING)
11)	Region: GRE	ATER NORTH		

		transport	0 A 7FTTF
2		transport       Department:	GAZETTE LGKZNG29-2018-
		Transport Province of KwaZulu-Natal	OCT
			REGION: ALL
12.1		TO DURBAN	
	Langalibal Road – (in	om any of the Inner Circle points/ranks (internal) on Road D403, (Mfeka's K lele School, left into MR93, into KwaMashu Highway (M25), into North Coas ito Soldier's Way, right into Queen Street, right into Field Street and proceed (right into Leopold Street, right into Warwick Avenue, into Centenary Road a I Rank).	st Road (R102), into Umgeni d to Soldier's Way Taxi
	1.2. ALTE	RNATIVE ROUTE	
	to the N3,	above route into KwaMashu Highway (M25), turn right into the on-ramp to t along the N3, into Old Dutch Road, - (left into Centenary Road and proceed (into Alice Street, right into Soldier's Way, right into Soldier's Way Taxi Ran	d to Centenary Road Taxi
	1.3. ALTE	RNATIVE ROUTE	
	left into the the off-ram	te (1) above, into KwaMashu Highway (M25), turn right into the on-ramp to the off-ramp to Inanda Road (M21), into Sea Cow Lake Road, right into North np to Inanda Road (M21), along the off-ramp, left into Umgeni Road (M19), 02), and proceed to Soldier's Way or Centenary Road Taxi Rank using rout	Coast Road, or, turn left into along M19) – into Umgeni
	D403, or, f	Ohlange Cash and Carry on Westham Drive, along the Road leading to D4 follow the road which goes pass Ohlange High School on the South Side) – u Highway (M25), and along any of the routes detailed above.	03, - (right along and left into - left into MR93, into
	RETURN I 1.5. DURE	ROUTE: BAN TO AMAOTI	
	KwaMashu	lier's Way Taxi Rank into Field Street, into Albert Street, into Umgeni Road, u Highway (M25), along M25, into Main Road 93, along MR93, turn right int lele School, and proceed to any of the Inner Circle Points or Informal Ranks	o D403, along D403 passing
	RESTRIC	TED FROM PICKING UP AT KWA LANGALIBALELE SCHOOL ON THE FORT	ORWARD JOURNEY AND
	1.6. ALTE	RNATIVE RETURN ROUTE	
	Road, into	lier's Way Taxi Rank into Field Street, left into Leopold Street, along Leopol the N3 Western Freeway, along the N3, left into the on-ramp to the N2, into np to KwaMashu Highway (MR25), into MR93, and continue as per the retu	o N2, along the N2, left into
	1.7. RETU	IRN ROUTE	
	Road, into	tenary Road Taxi Rank, right into Market Road, left into Alice Street, left into North Coast Road, into KwaMashu Highway (M25), into MR93 and continu tive Return Route 1 A.	
	1.8.ALTEF	RNATIVE RETURN ROUTE	
	along the I	tenary Road Taxi Rank right into Market Road, right into Leopold Street, int N3, left into the on-ramp to the N2, into the N2, along the N2, left into the of N25), left into M25, into MR93 and continue as per Return Route 1 and Alte	ff-ramp to KwaMashu
12.2	ROUTE 3		
	ΑΜΑΟΤΙ Τ	TO MOUNT EDGECOMBE	
	D403, pas ramp to th	om any of the Inner Circle Points / Informal Ranks (Amaoti) on Road D403 ( sing Langalibalele School, turn left into Main Road 93, into KwaMashu High e N2, left along the N2, turn left into M41 off-ramp, left into Metropolitan Ro be, outside the Hotel and return.	nway (M25), left into the on-

		transport Department: Transport Province of KwaZulu-Natal	GAZETTE LGKZNG29-2018- OCT REGION: ALL
12.3	ROUTE 4		
	1. AMAOT	I TO CROSS ROADS (KWAMASHU)	
	into KwaM	oti (Inner Circle Points), along D403 pass Langalibalele School, left into Ma ashu Highway (M25), turn left into the off-ramp to Malandela Road / MR93 along the same route.	
	RETURN		
	4.2. KWAN	ASHU CROSS ROADS TO AMAOTI	
	on-ramp to	Mashu Cross Roads Taxi Rank (corner of Malandela Road / MR93), into M KwaMashu Highway (M25), into Main Road 93, along Main Road 93, turn angalibalele School and proceed to any of the Inner Circle Points / Informal	right into D403, along D403,
12.4	ROUTE 6		
	АМАОТІ Т	O VERULAM	
	Langalibal Provincial	oti (Inner Circle Points) (Zwelisha Informal Rank) Mfeka's Kraal, on Road E ele School, left into Main Road 92, along MR93 into KwaMashu Highway, le Road (R102), along R102, right into Wicks Street, turn left into Todd Street an approved Taxi Rank on Ireland Street and return.	eft into the on-tamp to the
12.5	ROUTE 7 AMAOTI T	O UMHLANGA ROCKS	
	left joining Phoenix H Drive (M12	om any of the Inner Circle Points / Informal Ranks on Road D403 (Mfeka's I Westham Drive, left into Lenham Drive, right into Northern Drive, left into F ighway, turning right into the on-ramp to M41, along M41, left into the off-ra 2), left into Umhlanga Rocks Drive, along M12, turn right into Lighthouse Ro ed to an approved taxi rank on Tanager Way.	Phoenix Highway, along
	LENHAM I	TION: {NO PICKING UP OF PASSENGER ON THE FORWARD JOURNE DRIVE UNTIL REACHING THE TAXI RANK ON TANAGER WAY AND NO JOURNEY UNTIL REACHING LENHAM DRIVE}	Y AFTER LEAVING SETTING DOWN ON THE

		<b>transport</b> Department: Transport <b>Province of KwaZulu-Natal</b>		GAZETTE LGKZNG29-2018- OCT REGION: ALL
1)	Application I	Number: APP0104597	2)	Gazette Number: LGKZNG29-2018-OCT
3)	Applicant: S ID NO. 66110 Association: ASSOCIATIC	15407081 ENGONYAMENI TAXI OWNERS	4)	Applicant Address: W1333 UMLAZI PO UMLAZI KWA-ZULU NATAL 4066
5)	Existing Lice ID NO. NOT	ence Holder: NOT APPLICABLE APPLICABLE	6)	Existing Licence Holder Address: NOT APPLICABLE
7)	Type of appl	ication: NEW OPERATING LICENCE	8)	Operating Licence Number: LKNKZN0124894
9)	Vehicle Type	: MINIBUS TAXI	10)	1 X 9-16 (SEATED) + 0 (STANDING)
11)	Region: NIN	GIZMU 1		
12.1	ENGONY ENGONY 1. From al Road (picl right into ( and along	up and drop along the way),left into P725 کاd Main Road, right into Alexander Avenue	into Mange, into Alex ght into C	31, left into D1017, left into D1011, into Inwabe gosuthu Highway, right into Prince Mcaizeni Drive, xander Avenue Taxi Rank, Isipingo and return into hurch Lane, left into Old Main Road and proceed to rse.



Department: Transport **Province of KwaZulu-Natal** 



**REGION: ALL** 

12.2 CONDITIONS:

1. PASSENGERS MAY BE PICKED UP AND/ OR SET DOWN ONLY AT DESIGNATED TAXI RANKS OR TAXI STOPS, WHICH SHALL EXCLUDE BUS STOPS.

2. ON THE INBOUND TRIP TO ISIPINGO, NO PASSENGERS MAY BE PICKED UP EN ROUTE FROM ENTERING MANGOSUTHU HIGHWAY UNTIL REACHING THE ALEXANDER AVENUE TAXI RANK.

3. ON THE RETURN TRIP TO ENGONYAMENI, NO PASSENGERS MAY BE SET DOWN UNTIL REACHING P 225.

4. ENTRY OR RANKING ON PRIVATE PROPERTY IS NOT PERMITTED WITHOUT THE WRITTEN PERMISSION OF THE LANDLORD, A COPY OF WHICH MUST BE SUPPLIED TO THE BOARD.

5. WITHOUT HAVING ENTERED INTO AN AGREEMENT WITH OTHER OPERATORS ON A COMMON ROUTE AS CONTEMPLATED BY SECTION 88(2)(B) OF ACT 22 OF 2000, THE PICKING UP OR SETTING DOWN OF PASSENGERS ON SUCH ROUTE ARE NOT PERMITTED . A COPY OF SUCH AGREEMENT MUST BE SUPPLIED TO THE BOARD.

6.AT RANK WHETHER ON - STREET OR OFF - STREET, ONLY THE TAXIS THAT CAN BE ACCOMODATED IN THE DERMACATED AREA MAY OCCUPY THE RANK, EXCESS VEHICLES MUST HOLD ELSEWHERE AT DESIGNATED HOLDING AREAS.

7. RANK PERMITS OR LETTERS OF AUTHORITY MUST BE PRODUCED IN RESPECT OF ALL RANKS IN MUNICIPAL AREAS, IN PARTICULAR MAJOR TOWNS AND CITIES AND IN PARTICULAR INTER-PROVINCIAL DESTINATIONS.

8. THE ALLOCATION OF ANY ROUTE OR PORTION OF A ROUTE IS SUBJECT TO THE CONDITION THAT IT HAS BEEN APPROVED AND ALLOCATED IN GOOD FAITH AND THAT SUCH ROUTE WILL BE INVALID SHOULD IT TRANSPIRE THAT THE ROUTE OR PORTION THEREOF WILL, OR HAS CAUSED CONFLICT DUE TO IT HAVING BEEN APPROVED BASED ON INCORRECT OR FALSE INFORMATION SUPPLIED TO THE BOARD OR AS A RESULT OF AN ERROR. IN SUCH INSTANCE THE OPERATING LICENCE MUST BE RETURNED TO THE BOARD FOR CORRECTION.

9. THE VEHICLE MUST BE COVERED BY MOTOR VEHICLE INSURANCE AS WELL AS PERSONAL LIABILITY INSURANCE

		<b>transport</b> Department: Transport Province of KwaZulu-Natal			GAZETTE LGKZNG29-2018- OCT REGION: ALL
1)	Application	Number: APP0104599	2)	Gazette Number: LG	KZNG29-2018-OCT
3)	Applicant: N ID NO. 7902	/F LUSHABA 286233085 : KWAMNYANDU TAXI OWNERS	4)	Applicant Address: M1150 UMLAZI PO UMLAZI 4031	
5)	Existing Lic ID NO. 7503	ence Holder: NE NDLOVU 035735089	6)	Existing Licence Ho AA 238 UMLAZI T/SH UMLAZI , DURBAN KWAZULU-NATAL KWA-ZULU NATAL 4031	
7)	Type of app OPERATING	lication: DECEASED TRANSFER AND NEW	8)	Operating Licence N	lumber: LKNKZN0147059
9)	Vehicle Type	e: MINIBUS TAXI	10)	1 X 9-16 (SEATED) +	0 (STANDING)
11)	Region: NIN	GIZMU 2			
12.1	KWAMNY ROUTE 1 1. FROM DINIZULU RIGHT IN AND PRO	Z RANK, JOIN SPINAL ROAD, TURN RIGHT J GROVE, TURN RIGHT INTO BHUBESI PLA ITO BOYI SIMELANE AVENUE, LEFT INTO M DCEED AS PER ROUTE 5.	CE AA	, TURN RIGHT INTO N	IGWENYA GROVE, TURN
	CHICAGO SPINAL F BHAMBA INTO MS LEFT INT PROCEE	M Z RANK, JOIN SOUTH SPINAL ROAD, TUR O CRESCENT AA AND RETURN RIGHT INTO ROAD, TURN INTO BHAMBATHA STREET, TU THA STREET, TURN LEFT INTO JEQE LN, T QHOBOZA CRESCENT, TURN LEFT INTO M O MAFUKUZELA STREET, RIGHT INTO JEQ D AND PROCEED AS PER ROUTE 5.	) SOU <sup>-</sup> URN II URN F NYAN	TH SPINAL ROAD TO ( NTO SHAKA CIRCLE (  RIGHT INTO MAFUKUZ DU ROAD, TURN RIGH	BB). TURN RÍGHT INTO ZELA STREET, TURN LEFT HT INTO NANDI ROAD,
12.3	3. FROM RETURN ROAD, T INTO MR	Z RANK JOIN ROAD 2403 TO PHASE 4.5.6.7 ALONG ROAD 2456, RIGHT INTO ROAD 240 URN INTO (MR60), UMBUMBULU ROAD TO 60, RIGHT INTO ROAD 2103 U SECTION, TU URN LEFT INTO GUM TREE CRESCENT, JO	03, RIO Y SEC IRN LE	GHT INTO 107159, RIG TION PHILANI AREA A EFT INTO ROAD2108,	HT INTO SOUTH SPINAL AND RETURN, TURN LEFT RIGHT INTO MAYIBUYE
12.4	4. FROM 1603, TU RIGHT IN	I M Z RANK JOIN MKHIWANE STREET, LEFT II RN RIGHT INTO UMDLEBE ROAD, RIGHT IN ITO ROAD 1603 INTO ROAD 1703, 1702, UNI DCEED AS PER ROUTE 5.	TO BA	NANA ROAD, LEFT JO	OIN UMDLEBE ROAD,



Department: Transport Province of KwaZulu-Natal



12.5	CLOS MAYIE DRIVE PASS STRE	E 5 ROM Z RANK, JOIN SOUTH SPINAL ROAD, LEFT INTO ROAD 2631 INTO KING SENZANGAKHONA E AND RETURN RIGHT INTO SOUTH SPINAL ROAD, TURN RIGHT INTO ROAD 2403, INTO BUYE STREET, TURN LEFT INTO PHAMBILI ROAD, P SECTION, TURN RIGHT INTO MAYIBUYE E, TURN LEFT INTO ROAD 421 AND JOIN MANGOSUTHU HIGHWAY, V ROBOT, PASS EZIMBUZINI, MSHIYENI HOSPITAL, PASS REUNION, JOIN M30, JOIN M4 FREEWAY TO DURBAN INTO WEST ET TO POINT ROAD, TURN LEFT INTO FIELD STREET, TURN LEFT INTO PINE STREET, ALONG SGATE TO MARKET, TO RANK 101/50 AND RETURN ALONG THE SAME ROUTE IN REVERSE.
	EF M/ WI DF IN	FROM Z RANK JOIN MKHIWANE STREET, LEFT INTO AYIBUYE DRIVE, TURN RIGHT INTO ROAD 1603, INTO PHRAIM MDALA INTO MAPHUMULO ROAD, RIGHT INTO ANGOSUTHU HIGHWAY TO SOUTH COAST ROAD PASS EMA, MOBENI, CLAIRWOOD, LEFT INTO EDWIN SWALES VC RIVE RIGHT INTO SARNIA ROAD, INTO UMBILO ROAD, RIGHT TO BEREA ROAD, LEFT INTO WARWICK AVENUE, RIGHT TO ALICE STREET, RIGHT INTO MARKET ROAD AND ROCEED TO MARKET RANK 101/50, AND RETURN.
	5.3.	FROM MANGOSUTHU HIGHWAY, RIGHT INTO ROAD NO. 12 AND PROCEED TURNING LEFT INTO EZIMBUZINI TAXI RANK OR PROCEED JOINING OLD SOUTH COAST ROAD, RIGHT INTO SOUTH COAST ROAD, PROCEED TO JOIN M4 INKOSI ALBERT LUTHULI FREEWAY AND PROCEED TO RANK 101/50.
	5.4.	FROM MANGOSUTHU HIGHWAY TURN LEFT INTO OFF RAMP TO MSHIYENI HOSPITAL AND TURNING LEFT INTO AN ON RAMP TO MANGOSUTHU HIGHWAY INTO SOUTH COAST ROAD AND PROCEED TO THE M4 (INKOSI ALBERT LUTHULI FREEWAY).LEFT INTO MOORE ROAD OFF RAMP INTO WARWICK AVENUE, RIGHT INTO ALICE STREET, RIGHT INTO MARKET ROAD AND PROCEED TO RANK 101/50 ON MARKET ROAD.
	OR	
	5.5.	FROM M4 RIGHT INTO WEST STREET INTO POINT ROAD, RIGHT INTO BAY TERRACE, RIGHT INTO STANGER STREET, LEFT INTO ORDNANCE ROAD, INTO LEOPARD STREET, INTO WARWICK AVENUE, RIGHT INTO ALICE STREET, RIGHT INTO MARKET ROAD AND PROCEED TO RANK 101/50 ON MARKET ROAD AND RETURN SUBSTANTIALLY ALONG THE SAME ROUTE IN REVERSE.
	5.6.	FROM M4 LEFT INTO MOORE ROAD OFF RAMP INTO WARWICK AVENUE, RIGHT INTO ALICE STREET, RIGHT INTO GREY STREET, RIGHT INTO QUEEN STREET AND PROCEED TO RANK ON QUEEN OUTSIDE THE CATHEDRAL, RANK 101 AND RETURN SUBSTANTIALLY ALONG THE SAME ROUTE IN REVERSE.

		<b>transport</b> Department: Transport Province of KwaZulu-Natal			GAZETTE LGKZNG29-2018- OCT REGION: ALL
1)	Application	Number: APP0104602	2)	Gazette Number: LG	KZNG29-2018-OCT
3)	Applicant: N ID NO. 7902	/IF LUSHABA 286233085 :: KWAMNYANDU TAXI OWNERS	4)	Applicant Address: M1150 UMLAZI PO UMLAZI 4031	
5)	Existing Lic ID NO. 7503	ence Holder: NE NDLOVU 035735089	6)	Existing Licence Ho AA 238 UMLAZI T/SH UMLAZI , DURBAN KWAZULU-NATAL KWA-ZULU NATAL 4031	
7)	Type of app OPERATING	lication: DECEASED TRANSFER AND NEW	8)	Operating Licence N	lumber: LKNKZN017305
9)	Vehicle Typ	e: MINIBUS TAXI	10)	1 X 9-16 (SEATED) +	0 (STANDING)
11)	Region: NIN	GIZMU 2			
12.1	ROUTE 1 1. FROM DINIZULI RIGHT IN AND PRO ROUTE 2 2. FROM CHICAGO SPINAL F BHAMBA INTO MS LEFT INT	Z RANK, JOIN SPINAL ROAD, TURN RIGHT U GROVE, TURN RIGHT INTO BHUBESI PLA NTO BOYI SIMELANE AVENUE, LEFT INTO M DCEED AS PER ROUTE 5.	CE AA IUGAE N RIG SOU URN II URN F NYAN	A, TURN RIGHT INTO N BE ROAD, LEFT INTO S HT INTO TH SPINAL ROAD TO NTO SHAKA CIRCLE ( RIGHT INTO MAFUKUZ DU ROAD, TURN RIGI	NGWENYA GROVE, TURN SOUTH SPINAL ROAD CC SECTION, SOUTH BB). TURN RIGHT INTO ZELA STREET, TURN LEFT HT INTO NANDI ROAD,
12.3	3. FROM RETURN ROAD, T INTO MR	3 Z RANK JOIN ROAD 2403 TO PHASE 4.5.6.7 ALONG ROAD 2456, RIGHT INTO ROAD 240 URN INTO (MR60), UMBUMBULU ROAD TO ` 260, RIGHT INTO ROAD 2103 U SECTION, TU URN LEFT INTO GUM TREE CRESCENT, JO	03, RIO Y SEC JRN LE	GHT INTO 107159, RIG TION PHILANI AREA A EFT INTO ROAD2108,	HT INTO SOUTH SPINAL AND RETURN, TURN LEFT RIGHT INTO MAYIBUYE
12.4	4. FROM 1603, TU RIGHT IN	4 M Z RANK JOIN MKHIWANE STREET, LEFT II RN RIGHT INTO UMDLEBE ROAD, RIGHT IN NTO ROAD 1603 INTO ROAD 1703, 1702, UNI DCEED AS PER ROUTE 5.	ITO BA	NANA ROAD, LEFT JO	OIN UMDLEBE ROAD,



Department: Transport Province of KwaZulu-Natal



12.5	CLOS MAYII DRIVI PASS STRE	TE 5 ROM Z RANK, JOIN SOUTH SPINAL ROAD, LEFT INTO ROAD 2631 INTO KING SENZANGAKHONA SE AND RETURN RIGHT INTO SOUTH SPINAL ROAD, TURN RIGHT INTO ROAD 2403, INTO BUYE STREET, TURN LEFT INTO PHAMBILI ROAD, P SECTION, TURN RIGHT INTO MAYIBUYE E, TURN LEFT INTO ROAD 421 AND JOIN MANGOSUTHU HIGHWAY, V ROBOT, PASS EZIMBUZINI, MSHIYENI HOSPITAL, PASS REUNION, JOIN M30, JOIN M4 FREEWAY TO DURBAN INTO WEST ET TO POINT ROAD, TURN LEFT INTO FIELD STREET, TURN LEFT INTO PINE STREET, ALONG SGATE TO MARKET, TO RANK 101/50 AND RETURN ALONG THE SAME ROUTE IN REVERSE.
	EF M W DF IN	FROM Z RANK JOIN MKHIWANE STREET, LEFT INTO AYIBUYE DRIVE, TURN RIGHT INTO ROAD 1603, INTO PHRAIM MDALA INTO MAPHUMULO ROAD, RIGHT INTO ANGOSUTHU HIGHWAY TO SOUTH COAST ROAD PASS EMA, MOBENI, CLAIRWOOD, LEFT INTO EDWIN SWALES VC RIVE RIGHT INTO SARNIA ROAD, INTO UMBILO ROAD, RIGHT TO BEREA ROAD, LEFT INTO WARWICK AVENUE, RIGHT TO ALICE STREET, RIGHT INTO MARKET ROAD AND ROCEED TO MARKET RANK 101/50, AND RETURN.
	5.3.	FROM MANGOSUTHU HIGHWAY, RIGHT INTO ROAD NO. 12 AND PROCEED TURNING LEFT INTO EZIMBUZINI TAXI RANK OR PROCEED JOINING OLD SOUTH COAST ROAD, RIGHT INTO SOUTH COAST ROAD, PROCEED TO JOIN M4 INKOSI ALBERT LUTHULI FREEWAY AND PROCEED TO RANK 101/50.
	5.4.	FROM MANGOSUTHU HIGHWAY TURN LEFT INTO OFF RAMP TO MSHIYENI HOSPITAL AND TURNING LEFT INTO AN ON RAMP TO MANGOSUTHU HIGHWAY INTO SOUTH COAST ROAD AND PROCEED TO THE M4 (INKOSI ALBERT LUTHULI FREEWAY).LEFT INTO MOORE ROAD OFF RAMP INTO WARWICK AVENUE, RIGHT INTO ALICE STREET, RIGHT INTO MARKET ROAD AND PROCEED TO RANK 101/50 ON MARKET ROAD.
	OR	
	5.5.	FROM M4 RIGHT INTO WEST STREET INTO POINT ROAD, RIGHT INTO BAY TERRACE, RIGHT INTO STANGER STREET, LEFT INTO ORDNANCE ROAD, INTO LEOPARD STREET, INTO WARWICK AVENUE, RIGHT INTO ALICE STREET, RIGHT INTO MARKET ROAD AND PROCEED TO RANK 101/50 ON MARKET ROAD AND RETURN SUBSTANTIALLY ALONG THE SAME ROUTE IN REVERSE.
	5.6.	FROM M4 LEFT INTO MOORE ROAD OFF RAMP INTO WARWICK AVENUE, RIGHT INTO ALICE STREET, RIGHT INTO GREY STREET, RIGHT INTO QUEEN STREET AND PROCEED TO RANK ON QUEEN OUTSIDE THE CATHEDRAL, RANK 101 AND RETURN SUBSTANTIALLY ALONG THE SAME ROUTE IN REVERSE .

		transport         Department:         Transport         Province of KwaZulu-Natal			GAZETTE LGKZNG29-2018- OCT REGION: ALL
1)	Application	Number: APP0104603	2)	Gazette Number: LG	KZNG29-2018-OCT
3)	Applicant: N ID NO. 7902	MF LUSHABA 286233085 I: KWAMNYANDU TAXI OWNERS	4)	Applicant Address: M1150 UMLAZI PO UMLAZI 4031	
5)	Existing Lic ID NO. 7503	ence Holder: NE NDLOVU 035735089	6)	Existing Licence Ho AA 238 UMLAZI T/SH UMLAZI , DURBAN KWAZULU-NATAL KWA-ZULU NATAL 4031	
7)	Type of app OPERATING	lication: DECEASED TRANSFER AND NEW	8)	Operating Licence N	lumber: LKNKZN0147050
9)	Vehicle Typ	e: MINIBUS TAXI	10)	1 X 9-16 (SEATED) +	0 (STANDING)
11)	Region: NIN	IGIZMU 2			
12.1	KWAMN ROUTE 1 1. FROM DINIZULI RIGHT IN AND PRO ROUTE 2 2. FROM CHICAGO SPINAL I BHAMBA INTO MS	Z RANK, JOIN SPINAL ROAD, TURN RIGHT U GROVE, TURN RIGHT INTO BHUBESI PLA NTO BOYI SIMELANE AVENUE, LEFT INTO M DCEED AS PER ROUTE 5.	CE AA IUGAE N RIG ) SOU <sup>-</sup> URN II URN F NYAN	A, TURN RIGHT INTO N BE ROAD, LEFT INTO S HT INTO TH SPINAL ROAD TO NTO SHAKA CIRCLE ( RIGHT INTO MAFUKUZ DU ROAD, TURN RIGI	NGWENYA GROVE, TURN SOUTH SPINAL ROAD CC SECTION, SOUTH BB). TURN RIGHT INTO ZELA STREET, TURN LEFT HT INTO NANDI ROAD,
12.3	ROUTE 3 3. FROM RETURN ROAD, T INTO MR	ED AND PROCEED AS PER ROUTE 5. 3 2 RANK JOIN ROAD 2403 TO PHASE 4.5.6.7 1 ALONG ROAD 2456, RIGHT INTO ROAD 240 URN INTO (MR60), UMBUMBULU ROAD TO Y 260, RIGHT INTO ROAD 2103 U SECTION, TU TURN LEFT INTO GUM TREE CRESCENT, JO	03, RIO Y SEC IRN LE	GHT INTO 107159, RIG TION PHILANI AREA A EFT INTO ROAD2108,	HT INTO SOUTH SPINAL AND RETURN, TURN LEFT RIGHT INTO MAYIBUYE
12.4	4. FROM 1603, TU RIGHT IN	4 M Z RANK JOIN MKHIWANE STREET, LEFT II IRN RIGHT INTO UMDLEBE ROAD, RIGHT IN NTO ROAD 1603 INTO ROAD 1703, 1702, UNI DCEED AS PER ROUTE 5.	TO BA	NANA ROAD, LEFT JO	OIN UMDLEBE ROAD,



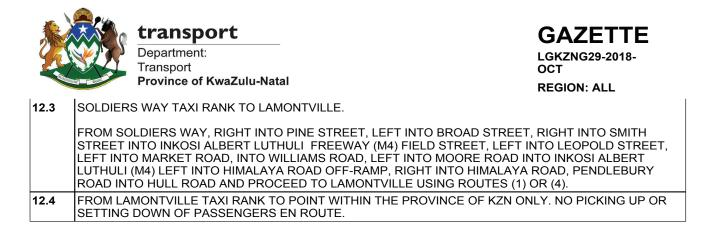
Department: Transport Province of KwaZulu-Natal



12.5	CLOS MAYII DRIVI PASS STRE	TE 5 ROM Z RANK, JOIN SOUTH SPINAL ROAD, LEFT INTO ROAD 2631 INTO KING SENZANGAKHONA E AND RETURN RIGHT INTO SOUTH SPINAL ROAD, TURN RIGHT INTO ROAD 2403, INTO BUYE STREET, TURN LEFT INTO PHAMBILI ROAD, P SECTION, TURN RIGHT INTO MAYIBUYE E, TURN LEFT INTO ROAD 421 AND JOIN MANGOSUTHU HIGHWAY, V ROBOT, PASS EZIMBUZINI, MSHIYENI HOSPITAL, PASS REUNION, JOIN M30, JOIN M4 FREEWAY TO DURBAN INTO WEST ET TO POINT ROAD, TURN LEFT INTO FIELD STREET, TURN LEFT INTO PINE STREET, ALONG SGATE TO MARKET, TO RANK 101/50 AND RETURN ALONG THE SAME ROUTE IN REVERSE.
	EF M W DF IN	FROM Z RANK JOIN MKHIWANE STREET, LEFT INTO AYIBUYE DRIVE, TURN RIGHT INTO ROAD 1603, INTO PHRAIM MDALA INTO MAPHUMULO ROAD, RIGHT INTO ANGOSUTHU HIGHWAY TO SOUTH COAST ROAD PASS EMA, MOBENI, CLAIRWOOD, LEFT INTO EDWIN SWALES VC RIVE RIGHT INTO SARNIA ROAD, INTO UMBILO ROAD, RIGHT TO BEREA ROAD, LEFT INTO WARWICK AVENUE, RIGHT TO ALICE STREET, RIGHT INTO MARKET ROAD AND ROCEED TO MARKET RANK 101/50, AND RETURN.
	5.3.	FROM MANGOSUTHU HIGHWAY, RIGHT INTO ROAD NO. 12 AND PROCEED TURNING LEFT INTO EZIMBUZINI TAXI RANK OR PROCEED JOINING OLD SOUTH COAST ROAD, RIGHT INTO SOUTH COAST ROAD, PROCEED TO JOIN M4 INKOSI ALBERT LUTHULI FREEWAY AND PROCEED TO RANK 101/50.
	5.4.	FROM MANGOSUTHU HIGHWAY TURN LEFT INTO OFF RAMP TO MSHIYENI HOSPITAL AND TURNING LEFT INTO AN ON RAMP TO MANGOSUTHU HIGHWAY INTO SOUTH COAST ROAD AND PROCEED TO THE M4 (INKOSI ALBERT LUTHULI FREEWAY).LEFT INTO MOORE ROAD OFF RAMP INTO WARWICK AVENUE, RIGHT INTO ALICE STREET, RIGHT INTO MARKET ROAD AND PROCEED TO RANK 101/50 ON MARKET ROAD.
	OR	
	5.5.	FROM M4 RIGHT INTO WEST STREET INTO POINT ROAD, RIGHT INTO BAY TERRACE, RIGHT INTO STANGER STREET, LEFT INTO ORDNANCE ROAD, INTO LEOPARD STREET, INTO WARWICK AVENUE, RIGHT INTO ALICE STREET, RIGHT INTO MARKET ROAD AND PROCEED TO RANK 101/50 ON MARKET ROAD AND RETURN SUBSTANTIALLY ALONG THE SAME ROUTE IN REVERSE.
	5.6.	FROM M4 LEFT INTO MOORE ROAD OFF RAMP INTO WARWICK AVENUE, RIGHT INTO ALICE STREET, RIGHT INTO GREY STREET, RIGHT INTO QUEEN STREET AND PROCEED TO RANK ON QUEEN OUTSIDE THE CATHEDRAL, RANK 101 AND RETURN SUBSTANTIALLY ALONG THE SAME ROUTE IN REVERSE .

	ALCONT OF		<b>transport</b> Department: Transport Province of KwaZulu-Natal			GAZETTE LGKZNG29-2018- OCT REGION: ALL
1) 3)	Ap ID	plicant: N/ NO. 51121	Number: APP0104659 A NYANDU 80602086 ASHDOWN TAXI ASSOCIATION	2) 4)	Gazette Number: LGF Applicant Address: P O BOX 258 EDENDALE PIETERMARTZBURG KWA-ZULU NATAL 3217	
5)			nce Holder: NOT APPLICABLE APPLICABLE	6)	Existing Licence Hol NOT APPLICABLE	der Address:
7)	Ту	pe of appli	ication: NEW OPERATING LICENCE	8)	Operating Licence N LGKZN0403002451	umber:
9) 11)			: MINIBUS TAXI GUNGUNDLOVU	10)	1 X 9-16 (SEATED) +	0 (STANDING)
12.1		ASHDOV	VN TERMINUS-DINGANE / DR DUBE (KPE00 (KPC0007).	070) T	O FREEDOM SQUARE	TERMINAL NO.1 OFF
			R DUBE, B18 MSIMANG, DABULAMANZI, Mł (EDENDALE),LANGALIBALELE(LONGMARK KET.			
		OUTBOUN	ND			
		FROM; FR (KPE007).	REEDOM SQUARE TERMINAL NO.1-OFF (KF	PC000	7) TO ASHDOWN TERI	MINUS'S/DR. DUBE
		FROM: ARCHBELL, JABU NDLOVU(LOOP),MOSES MABHIDA (EDENDALE),MR7,OLD EDENDALE, MKHIZES HILL DABULAMANZI,MSIMANG,B18,DR.DUBE.				DLD EDENDALE, MKHIZES
		ALTERNA	TE ROUTINGS:			
			ND			
		A. ARCHB EDENDAL	ELL ,JABU NDLOVU (LOOP),WEST .PRINCE .E,MR7 LOD EDENDALE, MKHIZES HILL, DA	E ALFF BULA	RED, CAMPSDRIFT, M MANZI MSIMANG 818	OSES OLD ,DR. DUBE.
		RESTRIC <sup>-</sup>	TIONS:			
		-	S AGAINST ASHDOWN TAXI ASSOCIATION			
		ALTERNA	TE ROUTINGS:			
		OUTBOUN	ND:			
		<ul> <li>A.1 RETIEF, PIETERMARITZ, WEST STREET BUS/TAXI STATION, WEST, LOOP, MOSES MABHIDA (EDENDALE),MR7,OLD EDENDALE, HERCHENSOHN.</li> <li>A.2 RETIEF, PIETERMARITZ, WEST STREET BUS/ TAXI STATION, WEST, BURGER MOSES MABHIDA EDENDALE,MR7,OLD EDENDALE, HERCHENSOHN.</li> <li>A.3 RETIEF, PIETERMARITZ, WEST STREET BUS/TAXI STATION, WEST, PINCE ALFRED, CAMPSDRIFT, MOSES MABHIDA (EDENDALE) LOOP, MOSES MABHIDA(EDENDALE),MR7 OLD EDENDALE, HERCHENSON.</li> <li>B1: RETIEF, BOOM, PINE, MOSES MABHIDA(EDENDALE),MR7,OLD EDENDALE,HERCHENSON.</li> </ul>				
		NONE	TIONS: CONDITIONS: S AGAINST ASHDOWN TAXI ASSOCIATION			

2		transport		GAZETTE	
ł		Transport Province of KwaZulu-Nata	I	OCT REGION: ALL	
1)	Application	Number: APP0104694	2)	Gazette Number: LGKZNG29-2018-OCT	
3)	Applicant: I ID NO. 7506	D BANDA 275338084 I: LAMONTVILLE TAXI OWNE	4)	Applicant Address: 1195 PHUNGULA AVENUE LAMONTVILLE 4027	
5)		ence Holder: NOT APPLICA APPLICABLE	BLE 6)	Existing Licence Holder Address: NOT APPLICABLE	
7)	Type of app	lication: NEW OPERATING I	LICENCE 8)	Operating Licence Number: NOTAVAILABLE	
9) 11)	Vehicle Typ Region: NIN		10)	1 X 12 (SEATED) + 0 (STANDING)	
12.1	FROM LA STREET INTO KA INTO PE AND BAO LEFT IN	, RIGHT INTO MBHELE STRE ULA ROAD, LEFT INTO KULU NDLEBURY ROAD, TURN LE CK TO LEICESTER ROAD, LE FO GRIMSBY ROAD, LEFT IN	EET AND JOING MHLC J STREET, LEFT INTO EFT INTO LEICESTER EFT INTO PENDLEBUF ITO LEICESTER, RIGH	I LUSHEZI ROAD, TURN LEFT INTO HADEBE ONGO ROAD, LEFT INTO HULL ROAD OR RIGH O GWALA STREET, RIGHT INTO HULL ROAD AN ROAD, LEFT INTO CREWE ROAD, DROP OFF IRY ROAD, LEFT INTO SOUTH COAST ROAD, HT INTO GRIMSBY ROAD, RIGHT INTO SOUTH ANK ON SOUTH COAST ROAD.	
	STREET FREEWA PENDLE	, RIGHT INTO WILLIAMS ROA AY (M4), LEFT INTO HIMALAA BURY ROAD, INTO HULL RC	AD, LEFT INTO MOOR (AS ROAD, OFF RAMF )AD AND PROCEED T	O HALL TAXI RANK (WARWICK AVENUE) WEST RE ROAD, INTO INKOSI ALBERT LUTHULI IP, RIGHT INTO HIMALAYAS ROAD, INTO TO LAMONTVILLE OR IN REVERSE	
	INTO INF	KOSI ALBERT LUTHULI FREE	EWAY (M4)	BROAD STREET, RIGHT INTO SMITH STREET O MARKET ROAD, INTO WILLIAMS ROAD, LEFT	
	INTO MO RIGHT II	OORE ROAD, INTO INKOSI A NTO HIMALAYA ROAD, PENE	LBERT LUTHULI (M4), DLEBURY ROAD, INTC	), LEFT INTO HIMALAYAS ROAD, OFF-RAMP O HULL ROAD AND PROCEED TO LAMONTVILL	E.
12.2	LUSHEZ LEFTHU ROAD, II ALBERT	I ROAD, TURN LEFT HADEB LL ROAD, RIGHT KAULA RO NTO PENDLEBURY ROAD, IN LUTHULI FREEWAY (M4), LE NRWICK AVENUE AND PROC	E STREET MBHELE S AD, LEFT TO KULU ST NTO HIMALAYAS ROA EFT INTO MOORE ROA	OCIATION LAMONTVILLE TO DURBAN: 1.JOIN STREET. JOIN MHLONGO ROAD, TURN STREET, GWALA STREET, RIGHT INTO HULL AD, TURN LEFT INTO THE ON-RAMP TO INKOSI DAD OFF-RAMP, ALONG MOORE ROAD, RIGHT IT INTO TOMATO HALL TAXI RANK IN WARWICH	
	PROCEE INTO PC STREET STREET RIGHT IN	ED TO SOLDIERS WAY TAXI INT ROAD, RIGHT INTO BAY , RIGHT INTO FIELD STREET , RIGHT INTO RUSSELL STR NTO A SERVICE ROAD BEHI	RANK. ALTERNATIVE TERRACE, RIGHT IN AND PROCEED TO S EET, LEFT INTO LEO ND ENGLISH MARKET	CE STREET, RIGHT INTO SOLDIERS WAY AND E (1) (M4), RIGHT INTO WEST STREET, RIGHT ITO SHEPSTONE STREET, LEFT INTO PINE SOLDIERS WAY TAXI RANK. ALONG PINE OPOLD STREET, LEFT INTO MARKET ROAD, ET AND PROCEED TO TOMATO HALL TAXI RANK OF PASSENGERS ALONG WEST STREET.	٢
	LEICEST ROAD, L BEREA F COMMEI STREET ALTERN RANK (V INTO INF HIMALA)	ER ROAD, RIGHT GRIMSBY EFT TO SOUTH COAST ROA ROAD, LEFT WARWICK AVEI RCIAL ROAD, RIGHT INTO W , AND PROCEED TO SOLDIE ATIVE ROUTE (1) ABOVE. RI VARWICK AVENUE) WEST S KOSI ALBERT LUTHULU FRE	ROAD TO JOIN SOUT AD, LEFT M7, RIGHT S NUE, RIGHT ALICE ST /ALNUT ROAD, RIGHT ERS WAY TAXI RANK ( ETURN JOURNEY. DU TREET, RIGHT INTO V EWAY (M4), LEFT INT JRY ROAD, INTO HULI	COM SWINTON ROAD RANK EITHER ACROSS TO ITH COAST ROAD, OR RIGHT PENDLEBURY SARNIA ROAD, RIGHT UMBILO ROAD, RIGHT TREET, RIGHT SOLDIERS WAY, TURN LEFT TO T INTO PINE STREET, RIGHT INTO FIELD OR TOMATO HALL TAXI RANK USING URBAN TO LAMONTVILLE TOMATO HALL TAXI WILLIAMS ROAD, LEFT INTO MOORE ROAD, TO HIMALAYAS ROAD, OFF-RAMP, RIGHT INTO L ROAD AND PROCEED TO LAMONTVILLE	_



		<b>transport</b> Department: Transport Province of KwaZulu-Natal			GAZETTE LGKZNG29-2018- OCT REGION: ALL
1)	Application N	lumber: APP0104697	2)	Gazette Number: LG	KZNG29-2018-OCT
3)	Applicant: X0 ID NO. 76010 Association:		4)	Applicant Address: P.O BOX 111 PAULPIETERSBURG 3180	
5)	Existing Lice ID NO. NOT A	nce Holder: NOT APPLICABLE PPLICABLE	6)	Existing Licence Hol NOT APPLICABLE	der Address:
7)	Type of appli	cation: NEW OPERATING LICENCE	8)	Operating Licence N	umber: NOTAVAILABLE
9)	Vehicle Type	OTHER	10)	1 X 0 (SEATED)	
11)	Region: UTH	JKELA			
12.1	TO KWA E UP 1 CHIL STRAIGH SIGN I GC CHILDREN THEN I GO AND I GO SCHOOL I BACK TO TURN LEF DROP 4 C	G FROM STAND NO.D1456 IN BILANYONI, I HIVA ROAD AND TURN LEFT NEXT TO KW D, I GO BACK TO BHIVA ROAD I TURN RIG TO STAND NO.D1480 I PICK UP 3 CHILDR STRAIGHT TO MDLULI ROAD ON THE RIG STRAIGHT UNTIL I REACH KWA-MAZIPHA STAIGHT, I TURN LEFT TO FISTOZ ROAD U TURN RIGHT TO ENTER THE GATE I DROI FISTOZ ROAD THEN I TURN RIGHT TO ZIKO T TO MDLALOSE ROAD, I GO STRAIGHT T HILDREN INSIDE THE PREMISES. I PARK C DOL IN THE AFTERNOON. THE SAME REVE	A-HLA HT TO EN AN HT HA GO TC THE F JNTIL P 11 C ODE F O RAII DUTSII	TSHWAYO STORE AT STAND NO.D1477 I P ID I GO STRAIGHT UN ND SIDE TO STAND N STAND NO.D1405 I I ROAD THEN I TURN R I REACH ISIHLANGUS HILDREN INSIDE THE OAD I GO BACK TO K NBOW CRECHE I ENT	T STAND NO.8/277 I PICK PICK UP 4 CHILDREN, I GO ITIL I REACH THE STOP NO.D1430 I PICK UP 2 PICK UP 2 CHILDREN IGHT TO ZIKODE ROAD BIKAZULU PRIMARY E PREMISES THEN I GO WAZIPHATHE ROAD I ER THE GATE AND I

		<b>transport</b> Department: Transport Province of KwaZulu-Natal		GAZETTE LGKZNG29-2018- OCT REGION: ALL
1)	Application N	Number: APP0104699	2)	Gazette Number: LGKZNG29-2018-OCT
3)	Applicant: TF ID NO. 67102 Association:		4)	Applicant Address: P O BOX 2307 PORT SHEPSTONE 4240
5)	Existing Lice ID NO. 60042	nce Holder: RB ZONDO 85462087	6)	<b>Existing Licence Holder Address:</b> P O BOX 2307 PORT SHEPSTONE 4240
7)		cation: DECEASED TRANSFER AND NEW LICENCE AND CONVERSION	8)	Operating Licence Number: 1280764
9)	Vehicle Type	: MINIBUS TAXI	10)	1 X 9-16 (SEATED) + 0 (STANDING)
11)	Region: UGU	I-OGWINI		
12.1	MAPHUMI BHULUNG PROCEEL PROCEEL MASELE, TAXI RAN	ULO, NKOMO, DLANGENI ESIKHALENI, NDU GA, THAFENI KWAHLONGWA, BHEQU, BRIE D TO PORT SHEPSTONE USING PARAGRAN D TO PORT SHEPSTONE TURN RIGHT TO M MBELE MKHIZE, MATOTO TURN AROUND K.	UMEN DGE, II PH 01 (WAM PROC	NSINGIZI SCHOOL D1055 BACK TO P55 DIRECT AND RETURN NYANDEZULU P55 IAMTOLO STORE ROAD A2408, SHIBE TO CEED AND JOIN P55 TO PORT SHEPSTONE
12.2	FAITH MIS SPORT G APOSTOL	WENI CRÈCHE, MACHI, TURN RIGHT INTO SSION, KWATATA, NQOKO BOTTLE STORE ROUND, KLUSNER FARM SETTLEMENT ST .IDEN, MEMEZI, NORWEGIAN CHURCH, KZ & DRIVE, BATES, PORT SHEPSTONE TAXI F	, MDL ORE, T JOIN	TURN LEFT IZOTSHA ROBOTS, ZEST, N N2 MARBURG AND TURN RIGHT INTO
12.3	CHURCH, BETINA S KWAFOSI UVONGO LUCKY LC SANDS, T	FAITH MISSION, KWATATA, NQOKO BOTT PORT GROUND, KLUSNER FARM SETTLEM , SOUTH COAST MALL, JOIN R620. SHELL BUS STOP, DOUGLAS MITCHEL, BIRD PAR DMATI, MIDAS, TURN LEFT AT ROBOT INTO	LE ST MENT Y BEA RK DR MAR N RIG	STORE, GO THROUGH IZOTSHA ROBOTS, ACH BUS STOP, UNION MOTORS, ST MITCHEL, ROP OFF, FEDERATED TIMBERS, MANABA, RINE DRIVE, MARGATE HOTEL, MARGATE GHT INTO ERASMUS ROAD, SAPS, AND TURN
12.4	PICK UP,			4, MZOTHO PICK UP, ZULU GUMBI, MTOLO Y TURN AROUND TO P55 TOWARDS, MARGATE
12.5	FARM, ST CROSS R UNION MO DROP OF	AND PIPE, MSIKABA A2410, SANGWENI TA OBOTS P55, FOSI, SHELLY BEACH BUS ST DTORS, ST MIKES DROP OFF R620, UVON	XI RA OP, T GO BL	URN RIGHT AND JOIN R620. PICK & PAY,

		transport		GAZETTE
SA		Department:		LGKZNG29-2018-
- ANSIGNAL	NE SUM	Transport Province of KwaZulu-Nat	al	
			_	REGION: ALL
12.6	GUGULEI	HU TO PORTSHEPSTONE	Ξ.	
	FARM. N BOTTLE S SETTLEM CHURCH,	YANDEZULÚ RANK, KWAŃ STORE, MDLUNGWANA, S/ ENT STORE, TURN LEFT I KZT, JOIN N2 MARBURG /	MADLALA, RAILWAY TRACKING, TURN RIG ITAKA, BOMELA CHURCH, FAITH CHURCH, ANGWENI RANK, BETENIA, SPORT GROUN ZOTSHA ROBOTS, ZEST, APOSTODEN, ME AND TURN RIGHT MANDELA DRIVE GATES RIGHT INTO PORT SHEPSTONE RANK DIRE	KWATATA, NQOKO D, FLUSNER FARM MEZI, NORWEGIAN , PORT NATAL, TAJ
	(THESE A	RE PICKING AND DROPPI	NGS).	
	ALTERNA	TIVE 1.		
	TURN LEF MCHUNU PICKUPS	T AT PLANGWENI, MATHA STORE, MBUMBAZI, TURI	ADLALA, RAILWAY TRACKING, TURN LEFT ( ANGE, MADLALA, MANSFIELD FARM, LAYN N OFF NORTON FARM, NYANDEZULU TAXI APH 01 TURN LEFT AT ROBOT T O RIDER \$ ND RETURN.	ETTE ROAD, D178 RANK, PROCEED WITH
	ALTERNA	TIVE 2.		
	MAFU, NC	)1. THINGWANA BRIDGE, I ENI, KWAMAFU NO.2, RAIL	ORT GROUNDS, COMMUNITY HALL ESIKHA MADWALENI, MZINDLE, KWA MAFU, NO. 1 1 WAY TRACKING TURN RIGHT P55 USING F	HINGWANA BRIDGE,
	ALTERNA	TIVE 3.		
	KWANTAK ROBOTS OSLO BEA MCARTHU	KA, BOMELA, KWATATA, A P55, FOSI, TURN LEFT MY ACH 01, OLSO BEACH 02, JR STREET REYNOLD STF	ADLALA, NSANGWINI, MADLALA TURN RIGH ASSEMBLIES OF GOD, SANGWENI, BUYANI OLA, DRIVE INN, MC DONALD FARM, NASH DAWN VIEW, SHIP WRECK, HOSPITAL, COI REET, DENNIS SHEPSTONE STREET, QUAF RIDER STREET INTO PORT SHEPSTONE T	, CROSS IZOTSHA GARAGE, BOBOYI RIVER, RNER STREET, RY ROAD CROSS ROBOT

		<b>transport</b> Department: Transport Province of KwaZulu-Natal			GAZETTE LGKZNG29-2018- OCT REGION: ALL
1)	Application N	lumber: APP0104704	2)	Gazette Number: LG	KZNG29-2018-OCT
3)	Applicant: N. ID NO. 86080 Association:		4)	Applicant Address: 2097 LINDELANI SIBONGILE TOWNSI 3000	HIP
5)	Existing Lice ID NO. NOT A	nce Holder: NOT APPLICABLE PPLICABLE	6)	Existing Licence Ho NOT APPLICABLE	lder Address:
7)	Type of appli	cation: NEW OPERATING LICENCE	8)	Operating Licence N	lumber: NOTAVAILABLE
9)	Vehicle Type	: OTHER	10)	1 X 0 (SEATED)	
11)	Region: UTH	UKELA			
12.1	LEFT TO N INTO STR MAKE A U STREETE PROCEEE PROCEEE CORNHILI PROCEEE STREET, PROCEEE	7 NOMZANSI NYEMBE SEVENTH STREET NOMZANSI NYEMBE STREET, PROCEED AL EET PST LOAD AT THE CORNER STREET I TURN AT STREET PST, TURN RIGHT INTO IGHT STREET, PROCEED ALONG MBASA S ALONG ZIGA SITHOLE STREET, TURN LE ALONG CORNHILL STREET OFF LOAD AT STREET VICTORIA TURN LEFT OLD ACRI ALONG OLD ACRE STREET, TURN LEFT A TURN LEFT EXCELSIOR OR AVE OFFLOAD ALONG EXCELSIOR AVE, TURN LEFT AT ALONG EXCELSIOR AVE, TURN LEFT AT	LONG PST A NOM TREE FT ZIC THAN E STR T UN AT UN UNION	NOMZANSI NYEMBE ND ROAD 98 AND PIC ZANSI STREET LOAD T, TURN LEFT ZIGA S GA SITHOLE STREET NGENI COMBINE SCH EET OFFLOAD AT DU ION STREET, TURN R UNDEE PRIMARY SCH N STREET AND OFF L	STREET, TURN LEFT K UP 4 CHILDREN AND OFF ON MBASA SITHOLE STREET TO CORNHILL STREET, OOL, CONTINUE WITH NDEE PRIMARY SCHOOL, CIGHT INTO WILSON HOOL (EXCELSIOR LANE) OAD AT CORNER

		<b>transport</b> Department: Transport Province of KwaZulu-Natal		GAZETTE LGKZNG29-2018- OCT REGION: ALL
1)	Application	Number: APP0104707	2)	Gazette Number: LGKZNG29-2018-OCT
3)	Applicant: JA	A KHUZWAYO )30763080 : NTUZUMA A&B TAXI OWNERS	4)	Applicant Address: 162 AMEN STREET WESTRICH KWA-ZULU NATAL 4037
5)		ence Holder: NOT APPLICABLE APPLICABLE	6)	Existing Licence Holder Address: NOT APPLICABLE
7)	Type of appl	ication: NEW OPERATING LICENCE	8)	<b>Operating Licence Number:</b> NOTAVAILABLE
9) 11)	Vehicle Type Region: GRE	: MINIBUS EATER NORTH	10)	1 X 13 (SEATED) + 0 (STANDING)
, 12.1	DURBAN	TO NTUZUMA A & B:		
	(R102), IN 2.2. INTO OFF-RAM LEFT INT EXPRESS MPANGE AND RET ANY OF 1 2.3. FROM AND PRC NB: ALL F	ITO NORTH COAST ROAD, LEFT INTO SEAD ALBERT STREET, INTO UMGENI ROAD, INT IP FROM THE N2 TO M21, LEFT INTO INAND O NEWLANDS WEST DRIVE, RIGHT INTO C. SWAY (NTUZUMA MAIN), RIGHT INTO MPISI LE ROAD, RIGHT INTO NKASA ROAD, LEFT URN ALONG INGCEBO DRIVE TO THE BUS THE ROUTES ON THE ABOVE ANNEXURE IN M RANK 251 IN WARWICK AVENUE, RIGHT I DCEED AS PER 2.2 OR 2.1 TO NTUZUMA. RESTRICTION IMPOSED DURING PROVISIO	COW L FO NE DA RO ASTLE ROAL INTO DEPC N REV NTO A	W UMGENI ROAD (M19), TURN RIGHT INTO AD (M21) ALONG M21 INTO INANDA HIGHWAY, EHILL DRIVE, LEFT INTO NEWLANDS D, LEFT INTO BHEJANE ROAD, LEFT INTO INGCEBO DRIVE AND PROCEED TO KWANTINI DT AND RETURN ALONG INGCEBO DRIVE TO ERSE. ALICE STREET, LEFT INTO ALBERT STREET
12.2	NTUZUM	A A&B TO DURBAN.		
	AND RET ROAD, LE	URN, TURNING LEFT INTO MQHAWE ROAD	), LEF <sup>.</sup> CAKA	INGCEBO DRIVE TO INTUZUMA BUS DEPORT T INTO EGUGWINI STREET, RIGHT INTO MPALA ROAD, LEFT INTO MPANGELE ROAD, RIGHT
	AND RET ROAD, RI MPANGE INTO CAS	URN, TURNING LEFT INTO MQHAWE ROAD GHT INTO MQHAWE ROAD, LEFT INTO ING	), LEF CEBC GHT M	INGCEBO DRIVE TO NTUZUMA BUS DEPOT T INTO EGUGWINI STREET, RIGHT INTO MPALA D DRIVE LEFT INTO NKASA ROAD, LEFT INTO IPISI ROAD, LEFT INTO NTUZUMA MAIN, LEFT GHT INTO BRIARDALE DRIVE, RIGHT INTO
	LEFT INT MQHAWE RIGHT IN INTO KHV	O MQHAWE ROAD, LEFT INTO EGUGWINI S E ROAD, LEFT INTO INGCEBO DRIVE, LEFT	STREE INTO FT IN GHT IN	NKASA ROAD, RIGHT INTO KHWEZI ROAD, TO SIGODI ROAD, LEFT INTO ZAZI ROAD, LEFT ITO PHINDAGEWE ROAD, LEFT INTO
	ALTERNA	ATIVE ROUTE.		
	INTO INA		INTO	A A & B, INTO INANDA ROAD (M21) ALONGM21 UMGENI ROAD (R102), INTO SOLDIERS WAY, AND PROCEED TO RANK 251 ON FIELD
		T INTO LEOPOLD STREET, RIGHT INTO WA K AVENUE {WARWICK AVENUE/OLD DUTCH		X AVENUE AND PROCEED TO RANK 251 IN ND TAXI RANK.

	<b>transport</b> Department:         Transport         Province of KwaZulu-Natal	GAZETTE LGKZNG29-2018- OCT REGION: ALL
12.3	CONDITIONS / RESTRICTIONS:	
	1.PASSENGERS MAY BE PICKED UP AND/OR SET DOWN ONLY AT DESIGNAT TAXI RANK OR TAXI STOP, WHICH SHALL EXCLUDE BUS STOPS.	ED
	2.RESTRICTION AND CONDITIONS IMPOSED BY THE TAXI APPEAL TRADITIONAL ON 04/02/2000 TO REMAIN IN FORCE.	
	3.THE HOLDER IS RESTRICTED FROM PICKING UP OR SETTING DOWN SHELENE AND THE SCHOOL, EITHER WAY.	
	4.ON THE FORWARD LEG TO DURBAN THE HOLDER IS RESTRICTED FROM PICKING UP PASSENGERS FROM LEAVING MALANDELA ROAD - OR NTUZUMA MAIN ROAD UNTIL REACHING THE DURBAN TAXI RANK.	
	5.ON THE RETURN JOURNEY TO NTUZUMA THE HOLDER IS RESTRICTED FR SETTING DOWN PASSENGERS UNTIL REACHING MALANDELA ROAD OR NTUZUMA MAIN ROAD, REPECTIVELY.	OM
	6.ENTRY OR RANKING ON PRIVATE PROPERTY IS NOT PERMITTED WITHOUT WRITTEN PERMISSION OF THE LANDLORD, A COPY OF WHICH MUST BE SUPPLIED TO THE BOARD.	r
	7.WITHOUT HAVING ENTERED INTO AN AGREEMENT WITH OTHER OPERATO ON A COMMON ROUTE, AS CONTEMPLATED BY SECTION 88(2)(B) OF ACT 22 OF 2000, THE PICKING UP OR SETTING DOWN OF PASSENGERS ON SUCH ROUTE IS NOT PERMITTED. A COPY OF SUCH AGREEMENT MUST BE SUPPLIED TO THE BOARD.	
	8.AT RANKS, WHETHER ON – STREET OR OFF – STREET, ONLY THE TAXIS THAT CAN BE ACCOMODATED IN THE DEMARCATED AREA MAY OCCUPY TH RANK, EXCESS VEHICLES MUST HOLD ELSEWHERE AT DESIGNATED HOLDING AREAS.	ΗE
	9.RANK PERMITS OR LETTERS OF AUTHORITY MUST BE PRODUCED IN RESPECT OF ALL RANKS IN MUNICIPAL AREAS, IN PARTICULAR MAJOR TOWNS AND CITIES AND IN PARTICULAR INTER-PROVINCIAL DESTINATIONS.	
	10. THE ALLOCATION OF ANY ROUTE OR PORTION OF A ROUTE IS SUBJECT TO THE CONDITION THAT IT HAS BEEN APPROVED AND ALLOCATED IN GOOD FAITH AND THAT SUCH ROUTE WILL BE INVALID SHOULD IT TRANSPIRE THAT THE ROUTE OR PORTION THEREOF WILL, OR HAS CAUSED CONFLICT DUE TO IT HAVING BEEN APPROVED BASED ON INCORRECT OR FALSE INFORMATION SUPPLIED TO THE BOARD OR AS A RESULT OF AN ERROR. IN SUCH INSTANCE THE OPERATING LICENCE MUST BE RETURNED TO THE BOARD FOR CORRECTION.	
	11.THE VEHICLE MUST BE COVERED BY MOTOR VEHICLE INSURANCE AS WELL AS PERSONAL LIABILITY INSURANCE.	



			<b>transport</b> Department: Transport Province of KwaZulu-Natal			GAZETTE LGKZNG29-2018- OCT REGION: ALL
1)	Ар	plication N	lumber: APP0104709	2)	Gazette Number: LG	KZNG29-2018-OCT
3)	IJр	plicant: L NO. 79081 sociation:		4)	Applicant Address: H903 NYALA ROAD KWA-MASHU 4360	
5)		isting Lice NO. 69012	nce Holder: EL MSIMANGA 85351089	6)	Existing Licence Hol G 607 MTATHELI RE NTUZUMA KWAZULU NATAL 4359	
7)	Ту	pe of appli	cation: NORMAL TRANSFER	8)	<b>Operating Licence N</b> LGKZN1403000340	umber:
9)		hicle Type		10)	1 X 12 (SEATED) + 0	(STANDING)
11)	Re	gion: GRE	ATER NORTH			
12.1		FROM TH ALONG AI DRIVE LE HIGHWAY INTO TAN RAMP TO PROCEEE	A TO PHOENIX (UMHLANGA) E STARTING POINT (ITHENDELE DRIVE TA NY OF THE INNER CIRCLE ROUTES 1 TO 4 FT INTO NTUZUMA ACCESS ROAD INTO IN ' RIGHT INTO INTO M41 LEFT INTO UMHLA AGER WAY RIGHT INTO LAGOON DRIVE R THE M4 RIGHT INTO ARGYLE ROAD LEFT D TO THE RANK (S) AS PER ANY OF THE R LEFT INTO THE N2 RIGHT INTO THE M41 A	WITH IDUST NGA F IGHT INTO OUTES	IN ŃTUZUMA TOWNS RIAL PARK ROAD LEF ROCKS DRIVE INTO LI INTO LIGHT HOUSE R UMGENI ROAD LEFT S (1.1 TO 1.5) ALTERN	HIP ALONG ITHENDELE FT INTO PHOENIX GHTHOUSE ROAD LEFT ROAD LEFT INTO AN ON INTO UMGENI ROAD AND IATIVE ROUTE ALONG
12.2		FROM KW ROAD, IN TO THE R 6.1.1 ALTE FROM KW ROAD, IN UMBHALA INNER CIF NEAR BHF 6.2. BEST FROM BE PROCEEE ITHENDEL 6.3. KWAM FROM KW HIGHWAY TO ANY O	SHU TO NTUZUMA (AMASHU MAIN TAXI RANK ON MALANDEL TO ITHENDELE DRIVE AND PROCEED TO ANK ON ITHENDELE DRIVE NEAR BHEKUZ ERNATIVE ROUTE (AMASHU MAIN TAXI RANK ON MALANDEL TO UNDIYAZANA GROVE, INTO INGCEBO I NE, RIGHT INTO IHOBHE AVENUE, LEFT IF RCLE ROUTES WITHIN NTUZUMA TAKE-OL EKUZULU DROVE. ER'S TAXI RANK TO NTUZUMA STER'S TAXI RANK TO NTUZUMA STER'S TAXI RANK LEFT INTO NTUZUMA (ANY OF THE INNER CIRCLE ROUTE(S) LE DRIVE AND BHEKUZULU DRIVE TAXI RA (ASHU CROSSROADS TO NTUZUMA (AMASHU CROSSROADS TAXI RANK, LEFT (M25), LEFT INTO NTUZUMA ACCESS RO/ OF THE INNER CIRCLE ROUTE(S) 1 TO 4 AE (LU DRIVE TAXI RANK.	THE IN 20LU I A ROA DRIVE, NTO IT JT ANI JT ANI ACCES 1 TO ANK.	INÈR CIRCLE ROUTES DRIVE. AD, INTO BHEJANE RO RIGHT INTO IBHUCU HENDELE DRIVE AND TO THE END POINT SS ROAD, RIGHT INTO 4 ABOVE, AND TO TH MALANDELA ROAD, I GHT INTO ITHENDELE	S WITHIN NTUZUMA AND DAD, LEFT INTO NYALA DRIVE, RIGHT INTO D PROCEED TO THE ON ITHENDELE DRIVE D ITHENDELE DRIVE AND HE END POINT ON

		0 A 7 F T F
	Example 1 Separtment: Transport	GAZETTE LGKZNG29-2018- OCT
	Province of KwaZulu-Natal	REGION: ALL
12.3	FROM ITHENDELE DRIVE TAXI RANK NEAR KWANOZAZA SHO (S) 1 TO 4 ABOVE INTO NTUZUMA ACESS ROAD RIGHT INTO K COAST ROAD INTO UMGENI ROAD (PROCEED TO SOLDIER'S OR RIGHT INTO LEOPOLD STREET STREET RIGHT INTO WAR AND PROCEED TO CENTENARY ROAD TAXI RANK.	PPING CENTRE ALONG ANY OF ROUTES (WAMASHU HIGHWAY (M25) INTO NORTH WAY AND TO SOLDIER'S WAY TAXI RANK
	FROM ITHENDELE DRIVE TAXI RANK NEAR KWANOZAZA SHO INNER CIRCLE ROUTES WITHIN NTUZUMA AS PER ROUTES 1 (M25) RIGHT INTO THE N2 LEFT INTO INANDA ROAD (M21) INT NORTH COAST ROAD AND PROCEED TO THE END POINTS AS	TO 4 ABOVE INTO KWAMASHU HIGHWAY TO SEA COW LAKE ROAD RIGHT INTO
	FROM THE STATING POINT IN 1.1 ABOVE INTO KWAMASHU HI INTO INANDA ROAD (M21) OFF RAMP LEFT INTO UMGENI ROA PROCEED TO THE END POINTS AS IN 1.1	
	FROM THE STARTING POINT IN 1.1 ABOVE INTO KWAMASHU I N2 LEFT INTO THE N3 ALONG THE N3 INTO OLD DUTCH ROAD PROCEED TO CENTENARY ROAD TAXI RANK OR INTO ALICE S PROCEED TO SOLDIER'S WAY TAXI RANK.	) (LEFT INTO CENTENARY ROAD AND
	FROM THE STARTING POINT IN 1.1 ABOVE INTO KWAMASHU I ROAD INTO UMGENI ROAD LEFT INTO ARGYLE ROAD RIGHT I RIGHT INTO BAY TERRACE RIGHT INTO STANGER STREET LE SOLDIER'S WAY RIGHT INTO QUEEN STREET RIGHT INTO FIE WAY TAXI RANK OR INTO LEOPOLD STREET RIGHT INTO WAF AND PROCEED TO CENTENARY ROAD TAXI RANK.	NTO BRICKHILL ROAD INTO POINT ROAD FT INTO ORDNANCE ROAD LEFT INTO LD STREET AND PROCEED TO SOLDIER'S
12.4	NTUZUMA TO PINETOWN	
	FROM THE STARTING POINT ON ITHENDELE DRIVE NEAR KW ANY OF THE INNER CIRCLE ROUTES 1 TO 4 WITHIN NTUZUMA LEFT INTO NTUZUMA ACCEDD ROAD RIGHT INTO KWAMASHU N2 ALONG THE N2 LEFT INTO INANDA ROAD (M21) OFF RAMP JOHNS AVENUE RIGHT INTO OLD MAIN ROAD LEFT INTO MOO AND PROCEED TO THE END POINT ON HILL STREET. AND	A TOWNSHIP ALONG ITHENDELE DRIVE J HIGHWAY (M25) TURN RIGHT INTO THE RIGHT INTO UMGENI ROAD (M19) INTO ST
	FROM THE STARTING POINT ABOVE ALONG THE ROUTES INE ALONG THE N2 INTO THE N3 INTO THE M13 RIGHT INTO OLD I RIGHT INTO HILL STREET AND PROCEED TO THE END POINT AND	MAIN ROAD RIGHT INTO MOODIE STREET
	FROM THE STARTING POINT ABOVE ALONG THE ROUTES INE ROAD (M19) ALONG THE M19 RIGHT INTO OTTO VOLEK ROAD REGENT STREET RIGHT INTO CHELSEA AVENUE LEFT INTO C ROAD RIGHT INTO OLD MAIN ROAD RIGHT INTO TRAFFORD R INTO KYALAMI ROAD INTO CIRCUIT ROAD LEFT INTO MALCOL INTO ALEXANDER ROAD LEFT INTO OLD MAIN ROAD RIGHT IN STREET AND PROCEED TO THE TAXI RANK ON HILL STREET.	D LEFT INTO SHEPSTONE ROAD LEFT INTO CHELSEA AVENUE LEFT INTO ESCOM ROAD LEFT INTO HILLCLIMB ROAD LEFT LM ROAD LEFT INTO ALBERT ROAD LEFT NTO MOODIE STREET RIGHT INTO HILL
12.5	NTUZUMA TO VERULAM	
	FROM THE STARTING POINT (ITHENDELE DRIVE TAXI RANK) I ALONG ANY OF THE INNER CIRCLE ROUTES WITHIN NTUZUM LEFT INTO NTUZUMA ACCESS ROAD RIGHT INTO KWAMASHL INTO R102 PASS WHITE HOUSE SHOPPING CENTRE ALONG F IRELAND STREET AND PROCEED TO AN APPROVED TAXI RAN	A TOWNSHIP ALONG ITHENDELE DRIVE J HIGHWAY (M25) ALONG THE M25 LEFT R102 RIGHT INTO WICK STREET LEFT INTO
	ALTERNATIVE ROUTE ALONG THE SAME ROUTE ABOVE INTO NTUZUMA ACCESS RO INTO PHOENIX HIGHWAY LEFT INTO R102 AND PROCEED TO	
	RESTRICTION: NO PICKING UP OF PASSENGERS ON PHOENIX	X HIGHWAY.

	transport	GAZETTE
- Gh	Department: Transport	LGKZNG29-2018-
	Province of KwaZulu-Natal	OCT REGION: ALL
12.6	DURBAN METRO TO NTUZUMA	
	FROM SOLDIER'S WAY TAXI RANK RIGHT INTO FIELD STREET INTO A ROAD INTO NORTH COAST ROAD INTO KWAMASHU HIGHWAY (M25) L ROAD ALONG NTUZUMA ACCESS ROAD RIGHT INTO ITHENDELE DRIV ALONG ANY OF THE INNER CIRLE ROUTES WITHIN NTUZUMA.	EFT INTO NTUZUMA ACCESS
	FROM CENTENARY ROAD TAXI RANK RIGHT INTO MARKET ROAD LEF ALBERT STREET INTO UMGENI ROAD INTO NORTH COAST ROAD INTO AND PROCEED TO THE END POINT ALONG ROUTES IN 5.1 ABOVE.	
	FROM SOLDIER'S WAY TAXI RANK RIGHT INTO FIELD STREET LEFT IN CANONGATE ROAD OR FROM CENTENARY ROAD TAXI RANK RIGHT I LEOPOLD STREET INTO CANONGATE ROAD INTO THE WESTERN FRE INTO KWAMASHU HIGHWAY (M25) AND PROCEED TO THE END POINT	NTO MARKET ROAD RIGHT INTO EEWAY (N3) INTO THE N2 LEFT
12.7	1. NTUZUMA TO DURBAN	
	FROM NTUZUMA TAXI RANK TO LHOBHE ROAD LEFT TO MBALANE ROULEFT TO LBHUCE DRIVE PICK AND DROP, RIGHT TO INGCEBO DRIVE (MTHELEKISI (PICK AND DROP), RIGHT TO MADAMFANA (PICK AND DROP), LEFT TO INGCEBO DRIVE (PICK AND DROP), RIGHT TO POLICE STATION LEFT TO UNNAMED ROAD RIGHT TO LBHUCE (PICK XAMU (PICK UP), LEFT TO LHOBHE PICK AND DROP PASSENGERS), I AND DROP) AND TURN BACK TO ENGEN GARAGE WITH ITHENDELE D LEFT TO IVONDWE (PICK AND DROP), RIGHT TO BUHLE BODWA WALK (WITH BUHLE BODWA WALK (PICK AND DROP) LEFT TO IVONDWE (PICK AND DROP), RIGHT TO BUHLE BODWA WALK (PICK AND DROP) LEFT TO IVONDWE (PICK AND DROP) LEFT TO ITHENDELE DRIVE (PICK AND DROP), RIGHT TO SIQUBUQUBU ROAD (PICK AND DROP), RIGHT TO SIQUBUQUBU ROAD (PICK AND DROP) RIGHT TO NKATHAZO ROAD (NEW ROAD-PICK AND DROP), THEN L (NHLUNWANE) PICK AND DROP.	E PICK AND DROP, RIGHT TO ROP), RIGHT TO LBHUCE DRIVE IT O NDIYAZANA (PICK AND INTSISHO PASS NTUZUMA UP PASSENGERS) RIGHT TO LEFT TO ITHENDELE DRIVE (PICK ORIVE (PICK UP PASSENGERS) K (PICK AND DROP), RETURN CK AND DROP) LEFT TO CK AND DROP) LEFT TO CK AND DROP), RETURN AND ICK AND DROP) PASS NTUZUMA URN BACK TO SINAMUVA DRIVE DP), LEFT TO XOLANI NGCOBO ROP), RIGHT TO UNNAMED ROAD ( D DROP) TURN RIGHT THEN
	ALTERNATIVE ONE	
	FROM NTUZUMA ACCESS (NHLUNGWANE) TURN RIGHT TO M25, RIGH (M21), INTO SEA COW LAKE, RIGHT TO NORTH COAST ROAD AND PRO TAXI RANK AND RETURN TO NTUZUMA ON THE SAME ROUTE.	
	ALTERNATIVE TWO:	
	FROM NTUZUMA ACCESS, TURN RIGHT TO M25, INTO N2, LEFT TO IN LEFT TO UMNGENI ROAD (M19), AND PROCEED TO CENTENARY ROA NTUZUMA ON THE SAME ROUTE.	
	ALTERNATIVE THREE:	
	FROM NTUZUMA ACCESS TURN RIGHT TO M25, RIGHT TO N2, LEFT TO INTO ALICE STREET, RIGHT TO SOLDIERS WAY AND PROCCED TO SO RETURN TO NTUZUMA ON THE SAME ROUTE.	
	ALTERNATIVE FOUR:	
	FROM NTUZUMA ACCESS (NHLUNGWANE), RIGHT TO M25, RIGHT TO ROAD, TO UMNGENI LEFT TO ARGYLE ROAD, RIGHT TO BRICKFIELD, TERRACE, RIGHT TO STANGER STREET, LEFT TO ORDINANCE ROAD, TO QUEEN STREET, RIGHT TO FIELD STREET AND PROCEED TO	INTO POINT ROAD, RIGHT TO BAY

		<b>transport</b> Department: Transport <b>Province of KwaZulu-Natal</b>		GAZETTE LGKZNG29-2018- OCT REGION: ALL
12.8		IMA TO INDUSTRIAL PARK TUZUMA TAXI RANK TO IHOBHE F	OAD LEET TO MBALANE ROAF	) (PICK UP PASSENGERS)   FET
	TO IBHUG (PICK AN DROP), L INGCEBO TO UNNA IHOBHE I BACK TO AND DRO (PICK AN LEFT TO LEFT TO DRIVE (P DINUZUL SIQUBUG NKATHAZ DRIVE (P RIGHT TO	CE DRIVE PICK AND DROP, RIGH D DROP), RIGHT TO MADAMFANA EFT TO INGCEBO DRIVE (PICK AI D DRIVE (PICK UP PASSENGERS), MED ROAD RIGHT TO IBHUCE (P PICK AND DROP PASSENGERS), I ENGEN GARAGE WITH ITHENDE DP), RIGHT TO BUHLE BODWA WA D DROP) LEFT TO IVONDWE (PICK BHEKUZULU DRIVE (PICK AND DR ITHENDELE DRIVE (PICK AND DR ICK AND DROP), AND TURN TO S U DRIVE (PICK AND DROP), LEFT QUBU ROAD (PICK AND DROP), LEFT QUBU ROAD (PICK AND DROP), LEFT QUBU ROAD (PICK AND DROP), LEFT D M25, TO HUNSLET ROAD AND F A ON THE SAME ROUTE.	TO INGCEBO DRIVE PICK ANI (PICK AND DROP), RIGHT TO ND DROP), RIGHT TO NDIYAZA RIGHT TO INTSISHO PASS NT ICK UP PASSENGERS) RIGHT LEFT TO ITHENDELE DRIVE (PI LE DRIVE (PICK UP PASSENGE LK (PICK AND DROP), RETURN K AND DROP) LEFT TO ITHENE ROP), RETURN AND WHEN RE/ OP) PASS NTUZUMA TAXI RAN OP) PASS NTUZUMA TAXI RAN INAMUVA DRIVE (PICK AND DR TO XOLANI NGCOBO WALK (PI GHT TO UNNAMED ROAD (PIC DROP), TURN RIGHT THEN IM O NTUZUMA ACCESS (NHLUNC	D DROP, RIGHT TO MTHELEKISI IBHUCE DRIVE (PICK AND NA (PICK AND DROP), LEFT TO UZUMA POLICE STATION LEFT TO XAMU (PICK UP ), LEFT TO ICK AND DROP) AND TURN ERS) LEFT TO IVONDWE (PICK WITH BUHLE BODWA WALK DELE DRIVE (PICK AND DROP) ACHING SANDLWANA DRIVE, NK, LEFT TO KING DINUZULU ROP), RETURN TO KING VICK AND DROP) RIGHT TO IMEDIATE LEFT TO ITHENDELE GWANE) PICK AND DROP,
12.9		IMA TO KWAMASHU		
	TO IBHUG (PICK AN DROP), L INGCEBC TO UNNA IHOBHE I TO ENGE DROP), F AND DRO TO BHEK TO ITHEN (PICK AN DINUZUL SIQUBUC NKATHAZ DRIVE (P ITHENDE BHEJANE	UZUMA TAXI RANK TO IHOBHE F CE DRIVE PICK AND DROP, RIGH D DROP), RIGHT TO MADAMFANA EFT TO INGCEBO DRIVE (PICK AI O DRIVE (PICK UP PASSENGERS), MED ROAD RIGHT TO IBHUCE (P PICK AND DROP PASSENGERS, L SN GARAGE WITH ITHENDELE DR SIGHT TO BUHLE BODWA WALK (F OP) LEFT TO IVONDWE (PICK AND UZULU DRIVE (PICK AND DROP), NDELE DRIVE (PICK AND DROP), D DROP), AND TURN BACK TO SI U DRIVE (PICK AND DROP), LEFT QUBU ROAD (PICK AND DROP), LEFT QUBU ROAD (PICK AND DROP), LEFT COROAD (NEW ROAD-PICK AND I ICK UP AND DROP),THEN LEFT T LE DRIVE, JOIN LINDA ROAD (NO E ROAD (NO PICKING AND DROPF ID RETURN TO NTUZUMA ON THE	TO INGCEBO DRIVE PICK ANI (PICK AND DROP), RIGHT TO ND DROP), RIGHT TO NDIYAZA RIGHT TO INTSISHO PASS NT ICK UP PASSENGERS) RIGHT EFT TO ITHENDELE DRIVE (PIC VE (PICK UP PASSENGERS) LI PICK AND DROP), RETURN WIT DROP) LEFT TO ITHENDELE D RETURN AND WHEN REACHIN ASS NTUZUMA TAXI RANK, LE NAMUVA DRIVE (PICK AND DRO TO XOLANI NGCOBO WALK (P IGHT TO UNNAMED ROAD (PIC DROP), TURN RIGHT THEN IMM O NTUZUMA ACCESS (NHLUNC PICKING UP AND DROPPING PING) LEFT TO LINDA NZAMA R	D DROP, RIGHT TO MTHELEKISI IBHUCE DRIVE (PICK AND NA (PICK AND DROP), LEFT TO UZUMA POLICE STATION LEFT TO XAMU (PICK UP), LEFT TO CK AND DROP) AND TURN BACK EFT TO IVONDWE (PICK AND TH BUHLE BODWA WALK (PICK ORIVE (PICK AND DROP) LEFT IG SANDLWANA DRIVE, LEFT FT TO KING DINUZULU DRIVE OP), RETURN TO KING PICK AND DROP) RIGHT TO CK AND DROP), RIGHT TO MEDIATE LEFT TO ITHENDELE GWANE) PICK AND DROP, INTO OF PASSENGERS) RIGHT TO



transport

Department: Transport **Province of KwaZulu-Natal**  GAZETTE LGKZNG29-2018-OCT REGION: ALL

12.10 5. NTUZUMA TO UMHLANGA ROCKS

	FROM NTUZUMA TAXI RANK TO IHOBHE ROAD LEFT TO MBALANE ROAD (PICK UP PASSENGERS), LEFT TO IBHUCE DRIVE PICK AND DROP, RIGHT TO INGCEBO DRIVE PICK AND DROP, RIGHT TO MTHELEKISI (PICK AND DROP), RIGHT TO MADAMFANA (PICK AND DROP), RIGHT TO IBHUCE DRIVE (PICK AND DROP), LEFT TO INGCEBO DRIVE (PICK UP PASSENGERS), RIGHT TO NDIYAZANA (PICK AND DROP), LEFT TO INGCEBO DRIVE (PICK UP PASSENGERS), RIGHT TO INTSISHO PASS NTUZUMA POLICE STATION LEFT TO UNNAMED ROAD RIGHT TO IBHUCE (PICK UP PASSENGERS), RIGHT TO INTSISHO PASS NTUZUMA POLICE STATION LEFT TO UNNAMED ROAD RIGHT TO IBHUCE (PICK UP PASSENGERS) RIGHT TO XAMU (PICK UP ), LEFT TO IHOBHE PICK AND DROP PASSENGERS), LEFT TO ITHENDELE DRIVE (PICK AND DROP) AND TURN TO ENGEN GARAGE WITH ITHENDELE DRIVE (PICK UP PASSENGERS) LEFT TO IVONDWE (PICK AND DROP), RIGHT TO BUHLE BODWA WALK (PICK AND DROP), RETURN WITH BUHLE BODWA WALK (PICK AND DROP), RETURN WITH BUHLE BODWA WALK (PICK AND DROP), LEFT TO ITHENDELE DRIVE (PICK AND DROP) LEFT TO BHEKUZULU DRIVE (PICK AND DROP), RETURN AND WHEN REACHING SANDLWANA DRIVE, LEFT TO HEKUZULU DRIVE (PICK AND DROP), RETURN AND WHEN REACHING SANDLWANA DRIVE, LEFT TO ITHENDELE DRIVE (PICK AND DROP), AND TURN BACK TO SINAMUVA DRIVE (PICK AND DROP), RETURN TO KING DINUZULU DRIVE (PICK AND DROP), LEFT TO XOLANI NGCOBO WALK (PICK AND DROP), RIGHT TO SIQUBUQUBU ROAD (PICK AND DROP), RIGHT TO UNNAMED ROAD (PICK AND DROP), RIGHT TO NKATHAZO ROAD (NEW ROAD-PICK AND DROP), TURN RIGHT THEN IMMEDIATE LEFT TO ITHENDELE DRIVE (PICK AND DROP), THEN LEFT TO NTUZUMA ACCESS (NHLUNGWANE) PICK AND DROP, RIGHT TO MA1, RIGHT WITH M41 AND OFF RAMP TO M12, LEFT WITH M12, INTO TRAFFIC CIRCLE, RIGHT TO UMHLANGA ROCKS DRIVE LEFT TO TANAGER WAY INTO UMHLANGA TAXI RANK AND RETURN TO NTUZUMA ON THE SAME ROUTE.
	RETURN 2
	FROM UMHLANGA TAXI RANK RIGHT TO CHATWEL , RIGHT TO UMHLANGA ROCKS DRIVE , BECOMES LIGHTHOUSE STREET , LEFT TO M12 , RIGHT TO M41 , INTO N2 , OFF RAMP, RIGHT TO M25.
12.11	5. NTUZUMA TO VERULAM.
	FROM NTUZUMA TAXI RANK TO IHOBHE ROAD LEFT TO MBALANE ROAD (PICK UP PASSENGERS), LEFT TO IBHUCE DRIVE PICK AND DROP, RIGHT TO INGCEBO DRIVE PICK AND DROP, RIGHT TO MTHELEKISI (PICK AND DROP), RIGHT TO MADAMFANA (PICK AND DROP), RIGHT TO IBHUCE DRIVE (PICK AND DROP), LEFT TO INGCEBO DRIVE (PICK AND DROP), RIGHT TO NDIYAZANA (PICK AND DROP), LEFT TO INGCEBO DRIVE (PICK UP PASSENGERS), RIGHT TO INTSISHO PASS NTUZUMA POLICE STATION LEFT TO UNNAMED ROAD RIGHT TO IBHUCE (PICK UP PASSENGERS), RIGHT TO XAMU (PICK UP ), LEFT TO IHOBHE PICK AND DROP PASSENGERS), LEFT TO ITHENDELE DRIVE (PICK AND DROP) AND TURN BACK TO ENGEN GARAGE WITH ITHENDELE DRIVE (PICK UP PASSENGERS) LEFT TO IVONDWE (PICK AND DROP), RIGHT TO BUHLE BODWA WALK (PICK AND DROP), RETURN WITH BUHLE BODWA WALK (PICK AND DROP), RETURN WITH BUHLE BODWA WALK (PICK AND DROP), RETURN WITH BUHLE BODWA WALK (PICK AND DROP), LEFT TO ITHENDELE DRIVE (PICK AND DROP) LEFT TO ITHENDELE DRIVE (PICK AND DROP) LEFT TO BHEKUZULU DRIVE (PICK AND DROP), RETURN AND WHEN REACHING SANDLWANA DRIVE, LEFT TO ITHENDELE DRIVE (PICK AND DROP), RETURN TO KING DINUZULU DRIVE (PICK AND DROP), RETURN AND WHEN REACHING SANDLWANA DRIVE, LEFT TO ITHENDELE DRIVE (PICK AND DROP), LEFT TO SINAMUVA DRIVE (PICK AND DROP), RETURN TO KING DINUZULU DRIVE (PICK AND DROP), LEFT TO NUNAMED ROAD (PICK AND DROP), RIGHT TO SIQUBUQUBU ROAD (PICK AND DROP), LEFT TO NTUZUMA ACCESS (NHLUNGWANE) PICK AND DROP, RIGHT TO NKATHAZO ROAD (NEW ROAD-PICK ANDDROP), TURN RIGHT THEN IMMEDIATE LEFT TO ITHENDELE DRIVE (PICK UP AND DROP), THEN LEFT TO NTUZUMA ACCESS (NHLUNGWANE) PICK AND DROP, RIGHT TO M25 OFF RAMP AND TURN TO R102 (MT. EDGE COME) PASS OTTAWA (DROP OFF ONLY), LEFT TO M27 INTO IRELAND STREET TO IRELAND STREET TAXI RANK AND RETURN ON THE SAME ROUTE.



**transport**Department:

Transport Province of KwaZulu-Natal GAZETTE LGKZNG29-2018-OCT REGION: ALL

**12.12** 7. NTUZUMA TO PINETOWN

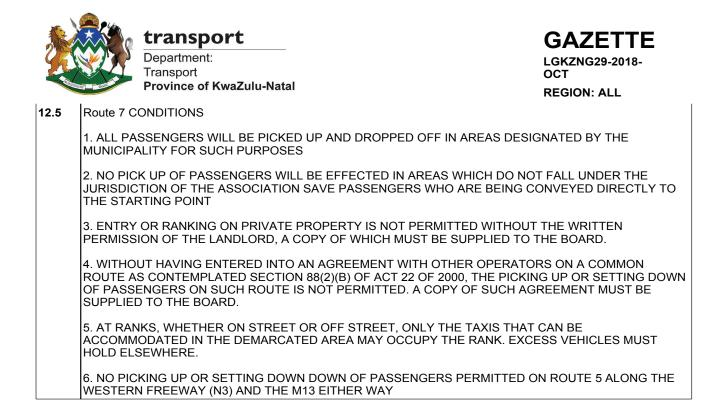
	FROM NTUZUMA TAXI RANK TO IHOBHE ROAD LEFT TO MBALANE ROAD (PICK UP PASSENGERS), LEFT TO IBHUCE DRIVE PICK AND DROP, RIGHT TO INGCEBO DRIVE PICK AND DROP, RIGHT TO MTHELEKISI (PICK AND DROP), RIGHT TO MADAMFANA (PICK AND DROP), RIGHT TO IBHUCE DRIVE (PICK AND DROP), LEFT TO INGCEBO DRIVE (PICK AND DROP), RIGHT TO NDIYAZANA (PICK AND DROP), LEFT TO INGCEBO DRIVE (PICK UP PASSENGERS), RIGHT TO INTSISHO PASS NTUZUMA POLICE STATION LEFT TO UNNAMED ROAD RIGHT TO IBHUCE (PICK UP PASSENGERS), RIGHT TO XAMU (PICK AND DROP) AND TURN TO IHOBHE (PICK AND DROP PASSENGERS), LEFT TO ITHENDELE DRIVE (PICK AND DROP) AND TURN TO ENGEN GARAGE WITH ITHENDELE DRIVE (PICK UP PASSENGERS) LEFT TO IVONDWE (PICK AND DROP) AND TURN TO ENGEN GARAGE WITH ITHENDELE DRIVE (PICK UP PASSENGERS) LEFT TO IVONDWE (PICK AND DROP) LEFT TO INDONDWE (PICK AND DROP) LEFT TO INDONDWE (PICK AND DROP) LEFT TO ITHENDELE DRIVE (PICK AND DROP) LEFT TO BHEKUZULU DRIVE (PICK AND DROP), RETURN AND WHEN REACHING SANDLWANA DRIVE, LEFT TO BHEKUZULU DRIVE (PICK AND DROP) PASS NTUZUMA TAXI RANK, LEFT TO KING DINUZULU DRIVE (PICK AND DROP) AND TURN TO SINAMUVA DRIVE (PICK AND DROP), RETURN TO KING DINUZULU DRIVE (PICK AND DROP), AND TURN TO SINAMUVA DRIVE (PICK AND DROP), RETURN TO KING DINUZULU DRIVE (PICK AND DROP), REFT TO NIGHT TO NKATHAZO ROAD (NEW ROAD-PICK AND DROP), RIGHT TO UNNAMED ROAD (PICK AND DROP), RIGHT TO NKATHAZO ROAD (NEW ROAD-PICK AND DROP), RIGHT TO NTUZUMA ACCESS (NHLUNGWANE) PICK AND DROP , RIGHT TO M25, RIGHT TO N2, OFF RAMP TO M19, INTO ST. JOHNS AVENUE RIGHT TO JOSIAH GUMEDE ROAD LEFT TO MOODIE STREET , RIGHT TO HILL STREET TAXI RANK AND RETURN ON THE SAME ROUTE.
	RETURN.
	FROM HILL STREET TAXI RANK, LEFT TO MOODIE STREET, RIGHT TO JOSIAH GUMEDE STREET, LEFT TO BERMS ROAD, RIGHT TO M19, OFF RAMP TO N2, OFF RAMP TO M25, LEFT TO NTUZUMA ACCESS, PICK AND DROP, RIGHT TO ITHENDELE DRIVE, PICK AND DROP PASS NKATHAZO ROAD, PICK AND DROP AROUND NTUZUMA UNITS UNTLL REACHING NTUZUMA TAXI RANK.
12.1	3 2. NTUZUMA TO CROSSROAD
	FROM NTUZUMA TAXI RANK TO LHOBHE ROAD LEFT TO MBALANE ROAD (PICK UP PASSENGERS), LEFT TO IBHUCE DRIVE PICK AND DROP, RIGHT TO INGCEBO DRIVE PICK AND DROP, RIGHT TO MTHELEKISI (PICK AND DROP), RIGHT TO MADAMFANA (PICK AND DROP), RIGHT TO IBHUCE DRIVE (PICK AND DROP), LEFT TO INGCEBO DRIVE (PICK AND DROP), RIGHT TO NDIYAZANA (PICK AND DROP), LEFT TO INGCEBO DRIVE (PICK UP PASSENGERS), RIGHT TO INTSISHO PASS NTUZUMA POLICE STATION LEFT TO UNNAMED ROAD RIGHT TO IBHUCE (PICK UP PASSENGERS) RIGHT TO XAMU (PICK UP ), LEFT TO LHOBHE PICK AND DROP PASSENGERS), LEFT TO ITHENDELE DRIVE (PICK AND DROP) AND TURN BACK TO ENGEN GARAGE WITH ITHENDELE DRIVE (PICK UP PASSENGERS) LEFT TO IVONDWE (PICK AND DROP), RIGHT TO BUHLE BODWA WALK (PICK AND DROP), RETURN WITH BUHLE BODWA WALK (PICK AND DROP) LEFT TO IVONDWE (PICK AND DROP), RETURN AND WHEN REACHING SANDLWANA DRIVE, LEFT TO IHENDELE DRIVE (PICK AND DROP), RETURN AND WHEN REACHING SANDLWANA DRIVE, LEFT TO ITHENDELE DRIVE (PICK AND DROP), RETURN AND WHEN REACHING SANDLWANA DRIVE, LEFT TO ITHENDELE DRIVE (PICK AND DROP), RETURN AND WHEN REACHING SANDLWANA DRIVE, LEFT TO ITHENDELE DRIVE (PICK AND DROP), RETURN AND WHEN REACHING SANDLWANA DRIVE, LEFT TO ITHENDELE DRIVE (PICK AND DROP), RETURN AND WHEN REACHING SANDLWANA DRIVE, LEFT TO ITHENDELE DRIVE (PICK AND DROP) PASS NTUZUMA TAXI RANK, LEFT TO KING DINUZULU DRIVE (PICK AND DROP), AND TURN TO SINAMUVA DRIVE (PICK AND DROP), RETURN TO KING DINUZULU DRIVE (PICK AND DROP), LEFT TO XOLANI NGCOBO WALK (PICK AND DROP) RIGHT TO SIQUBUQUBU ROAD (PICK AND DROP), RIGHT TO UNNAMED ROAD (PICK AND DROP), RIGHT TO NKATHAZO ROAD (NEW ROAD- PICK AND DROP), TURN RIGHT THEN IMMEDIATE LEFT TO ITHENDELE DRIVE (PICK UP AND DROP), THEN LEFT TO NTUZUMA (NHLUNGWANE) PICK AND DROP, RIGHT TO M25 OFF RAMP ON CURNICK NDLOVU WAY, DROP OFF PASSENGERS RIGHT TO MALANDELA ROAD INTO CROSSROAD TAXI RANK AND RETURN ON THE SAME ROUTE.

		<b>transport</b> Department: Transport Province of KwaZulu-Natal			GAZETTE LGKZNG29-2018- OCT REGION: ALL
1)	Application N	lumber: APP0104711	2)	Gazette Number: LG	KZNG29-2018-OCT
3)	Applicant: M ID NO. 69121 Association:		4)	Applicant Address: P.O BOX 448 GREYTOWN 3050	
5)	Existing Lice ID NO. NOT A	nce Holder: NOT APPLICABLE APPLICABLE	6)	Existing Licence Hol NOT APPLICABLE	der Address:
7)	Type of appli	cation: NEW OPERATING LICENCE	8)	Operating Licence N	umber: NOTAVAILABLE
9)	Vehicle Type	: OTHER	10)	1 X 0 (SEATED)	
11)	Region: UTH	UKELA			
12.1	UP JUST THREE KI SCOTLAN KID AT RO BRIDGE, AUTHORI GREYTOV GREYTOV LITTLE EL	MPOFU AREA PICK UP ONE CHILD MY N BEFORE MSINGA CIRCUIT OFFICE CONT DS AT THE POLICE STATION, JOIN TUGE D HOSPITAL AND PICK UP THREE KIDS, DCK OF LIFE CHURCH AND TURN BACK TURN LEFT TOWARDS GREYTOWN PICK TY, PROCEED TO MAWOZINI AREA TO P VN. 1ST DROP OFF AT GREYTOWN HIG WN JUNIOR, TO KAMALAND PRE-SCHOO LEPHANT THEN TAKE KATEKATE STREE TERNOON USE THE SAME ROUTE IN RE	TINUE S ELA FER TURN F TO R33 (UP ONI PICK UP H SCHO DL USING T TOTHI	TRAIGHT WITH THE M RY MAIN ROAD R33 T RIGHT TO MBHONO RO DRIVE STRAIGHT AND E CHILD AT INKOSI M ONE CHILD AND DRIV OL THEN TAKE DURB O VOORTREKKER STR E LAST DROP OFF AT	AIN ROAD AND PICK UP OWARDS CHURCH OF OAD AND PICK UP ONE O CROSS TUGELA FERRY THEMBU TRIBAL E STRAIGHT TO AN STREET DROPOFF AT EET, DROPOFF AT

		<b>transport</b> Department: Transport			GAZETTE LGKZNG29-2018- OCT
	SALVE SALVE	Province of KwaZulu-Natal			REGION: ALL
1)	Application I	Number: APP0104721	2)	Gazette Number: LG	KZNG29-2018-OCT
3)	Applicant: KI ID NO. 60011 Association: ASSOCIATIO	90727083 UMLAZI NORTH TAXI OWNERS	4)	Applicant Address: BB 1073 UMLAZI MAFUKUZELA STRE 4066	ET
5)	Existing Lice ID NO. 58082	ence Holder: MA MGOBOZI 85389087	6)	Existing Licence Hol G 737 UMLAZI T/SHIP KWAZULU NATAL KWA-ZULU NATAL 4031	der Address:
7)	Type of appli OPERATING	ication: DECEASED TRANSFER AND NEW LICENCE	8)	Operating Licence N	umber: LKNKZN0146398
9)	Vehicle Type	: MINIBUS TAXI	10)	1 X 9-16 (SEATED) +	0 (STANDING)
11) 12.1	Region: NINC	GIZMU 2			
12.2	around to PICK 'N D M4, left int right into F Street, left OR "Queen St behind the and return 1.1. From Williams F forward ro 1.2. From Inkosi Albe NB:NO PI ON THE C	oved Taxi Rank Umlazi Station North side into King Dingane, left into Sibusiso Mdakane Roa ROP left into Prince Mshiyeni Memorial Hospit to Moore Road right into Warwick Avenue, turn Point Road right into Fisher Street, right into Sh into Queen Street Taxi Rank and proceed to C reet, right into Russell Street, left into Leopold e English Market, and proceed to the Taxi Rank as follows: Queen Street Taxi Rank, right into Russell Street to the Taxi Rank, right into Russell Street coad, left into Moore Road, into Inkosi Albert Lu ute in reverse Warwick Avenue Taxi Rank, left into West Street ert Luthuli Freeway (M4), and proceed to Umla CKING UP OF PASSENGERS IN THE CBD O DUTWARD JOURNEY	id R19 al, bac right f epstor Queen Street c" eet, lef uthuli F eet, rig zi alor	02 PICK N' DROP left i ck to Mangosuthu Highv to West Street drop pas the Street, left into Pine s Street Rank , left into Market Road, t into Leopold Street, le Freeway (M4), and proc ht into Williams Road, le the forward route in r	nto Mangosuthu High Way way, left into R102, right into sengers along West Street Street, right into Field into the Service road ft into Market Road, into eed to Umlazi along the eft into Moore Road, into everse
12.2	From Appu King Dinga Edwin Swa turn right i Williams R Coast Roa per forwar	roved Taxi Rank Umlazi Station North side Sol ane into Sibusiso Mdakane Road becoming Ro ales VC Drive, M7 right into Sarnia Road pass nto Dalton Road to Approved Taxi Stop in Dalt Road, into Sydney Road, into Sarnia, Umbilo Ro ad, into Mangosuthu Highway (M30), RIGHT IN d route in reverse to Umlazi Taxi Rank at Umla	ad R1 Rossb on Roa oad, in ITO rC	902, PICK 'N DROP, jo ourgh, right turn Umbilo ad and return from Dalt to Edwin Swales VC Di OAD 1902 into Sibusiso	ining South Coast Road, Road right turn Gale Street on Road, turn right into rive (M7), right into South
12.3	From Appl into Sibusi into Isiping	roved Taxi Rank Umlazi Station North Side alo so Mdakane Road becoming Road R1902, Pl go Old Main Road left to approved Taxi Rank a ad back to Isipingo Old Main Road and procee	CK N'E t Alexa	ROP, turn left into Prin andra Road, left into Ch	ce Mcwayizeni and turn left burch Lane, turn right into
12.4	From Appr turn aroun left into Pr R102 turn	roved Taxi Rank Umlazi Station North Side So d back into King Dingane left into Sibusiso Ma ince Mcwahyenzi and turn left into Isipingo Old left into Prospection Industrial Area, PICK - Uf same route in reverse	akane I Main	Road becoming Road Road, turn right into Ra	R1902 PICK 'N DROP, turn ana Road, turn right into

		<b>transport</b> Department: Transport Province of KwaZulu-Natal		GAZETTE LGKZNG29-2018- OCT REGION: ALL
12.5	back to Ki Highway F proceed ir into Alexa	roved Taxi Rank Umlazi Station North Side ng Dingane left Sibusiso Mdakane Road be PICK 'N DROP Prince Mshiyeni Memorial Ho nto and along the Western Freeway (N3) tur ndra Road, Clark Road right into Moss Road Road, Westmed, and return along the same	coming Road R1902 PICK 'N D pspital turn left to R102 Umbilo F n left into M13 and turn left into l d right into Alexandra Road to A	ROP turn left Mangosuthu Road, Berea Road and Richmond Road, turn right pproved Taxi Stop in
12.6	<ol> <li>ALL PA MUNICIP/</li> <li>NO PIC JURISDIC THE STAI</li> <li>ENTRY PERMISS</li> <li>WITHO ROUTE A OF PASS SUPPLIEN</li> <li>AT RAN ACCOMM HOLD ELS</li> </ol>	ONDITIONS SSENGERS WILL BE PICKED UP AND DF ALITY FOR SUCH PURPOSES K UP OF PASSENGERS WILL BE EFFEC TION OF THE ASSOCIATION SAVE PASS RTING POINT OR RANKING ON PRIVATE PROPERTY I ION OF THE LANDLORD, A COPY OF WH UT HAVING ENTERED INTO AN AGREEM S CONTEMPLATED SECTION 88(2)(B) OF ENGERS ON SUCH ROUTE IS NOT PERM D TO THE BOARD. JKS, WHETHER ON STREET OR OFF STF IODATED IN THE DEMARCATED AREA M SEWHERE.	TED IN AREAS WHICH DO NO ENGERS WHO ARE BEING CO S NOT PERMITTED WITHOUT ICH MUST BE SUPPLIED TO T ENT WITH OTHER OPERATO ACT 22 OF 2000, THE PICKIN IITTED. A COPY OF SUCH AG REET, ONLY THE TAXIS THAT AY OCCUPY THE RANK. EXCE	T FALL UNDER THE ONVEYED DIRECTLY TO THE WRITTEN THE BOARD. RS ON A COMMON IG UP OR SETTING DOWN REEMENT MUST BE CAN BE ESS VEHICLES MUST
		KING UP OR SETTING DOWN DOWN OF N FREEWAY (N3) AND THE M13 EITHER '		N ROUTE 5 ALONG THE

		<b>transport</b> Department: Transport Province of KwaZulu-Natal		GAZETTE LGKZNG29-2018- OCT REGION: ALL
1)	Application	Number: APP0104723	2)	Gazette Number: LGKZNG29-2018-OCT
3)	Applicant: K ID NO. 6001 Association ASSOCIATIO	190727083 : UMLAZI NORTH TAXI OWNERS	4)	Applicant Address: BB 1073 UMLAZI MAFUKUZELA STREET 4066
5)	Existing Lice ID NO. 58082	ence Holder: MA MGOBOZI 285389087	6)	Existing Licence Holder Address: G 737 UMLAZI T/SHIP KWAZULU NATAL KWA-ZULU NATAL 4031
7)	OPERATING		8)	Operating Licence Number: LKNKZN0146882
9)	Vehicle Type	a: MINIBUS TAXI	10)	1 X 9-16 (SEATED) + 0 (STANDING)
11) 12.1	Region: NIN	GIZMU 2		
12.2	around to PICK 'N E M4, left in right into I Street, lef OR "Queen S behind the and returr 1.1. From Williams F forward rc 1.2. From Inkosi Alb NB:NO PI ON THE 0	King Dingane, left into Sibusiso Mdakane Roa DROP left into Prince Mshiyeni Memorial Hospit to Moore Road right into Warwick Avenue, turn Point Road right into Fisher Street, right into Sh t into Queen Street Taxi Rank and proceed to C treet, right into Russell Street, left into Leopold e English Market, and proceed to the Taxi Rank n as follows: Queen Street Taxi Rank, right into Russell Stre Road, left into Moore Road, into Inkosi Albert Lu bute in reverse Warwick Avenue Taxi Rank, left into West Stre ert Luthuli Freeway (M4), and proceed to Umla	ad R19 cal, bac i right t epstor Queen Street c" eet, lef uthuli F eet, rig zi alor	n Street Rank t, left into Market Road, into the Service road ft into Leopold Street, left into Market Road, into Freeway (M4), and proceed to Umlazi along the ght into Williams Road, left into Moore Road, into
12.2	From App King Ding Edwin Sw turn right Williams F Coast Roa per forwa	ane into Sibusiso Mdakane Road becoming Ro rales VC Drive, M7 right into Sarnia Road pass into Dalton Road to Approved Taxi Stop in Dalt Road, into Sydney Road, into Sarnia, Umbilo Ro	oad R1 Rosst on Ro oad, in ITO rC	bone Road, left into King Dingane, Borabora turn to 1902, PICK 'N DROP, joining South Coast Road, burgh, right turn Umbilo Road right turn Gale Street ad and return from Dalton Road, turn right into hto Edwin Swales VC Drive (M7), right into South DAD 1902 into Sibusiso Mdakane and proceed as ation North Side
12.3	From App into Sibus into Isiping	iso Mdakane Road becoming Road R1902, Pl go Old Main Road left to approved Taxi Rank a	CK N'E It Alexa	kesimbone Road, turn left into King Dingane left DROP, turn left into Prince Mcwayizeni and turn left andra Road, left into Church Lane, turn right into mlazi Taxi Rank along the same route in reverse
12.4	From App turn arour left into Pi R102 turn	nd back into King Dingane left into Sibusiso Ma rince Mcwahyenzi and turn left into Isipingo Old	akane I Main	bone Road turn left King Dingane, Borabora Road Road becoming Road R1902 PICK 'N DROP, turn Road, turn right into Rana Road, turn right into SET DOWN and return to Umlazi North Taxi Rank



		transport		GAZETTE
2		Department:		LGKZNG29-2018-
4		Transport Province of KwaZulu-Natal		ОСТ
				REGION: ALL
1)		Number: APP0104726	2)	Gazette Number: LGKZNG29-2018-OCT
3)	Applicant: SI ID NO. 66122 Association:		4)	Applicant Address: P O BOX10649 UMKOMAAS KWA ZULU-NATAL
				4170
5)	Existing Lice ID NO. NOT A	ence Holder: NOT APPLICABLE APPLICABLE	6)	Existing Licence Holder Address: NOT APPLICABLE
7)	Type of appli	ication: NEW OPERATING LICENCE	8)	<b>Operating Licence Number:</b> LGKZN1103000039
9)	Vehicle Type	: MINIBUS TAXI	10)	1 X 9-16 (SEATED) + 0 (STANDING)
11) 12.1	Region: NING	GIZMU 1 AS TO UMZINTO DEPART FROM UMKOMA		
	PICK UP F CROCWC ROAD, DF CROOKES ONTO R6 UMZINTO CROOKES	POINT ON R102 IS CLANSTALL CARAVAN F IRLD. DROP OFF AT RENISHAW STATION ( ROP OFF AT TAXI RANK ON AIRTH ROAD. 1 S HOSPITAL DROP OFF AT INTERSECTION 12. DROP OFF AT RAILWAY STATION - PAF . DROP OFF AT UMZINTO TAXI RANK TURI	PARK 2 ON R10 FURN 7 I OF R RK RYI N ARO ND TO	NIE TURN AROUND AND REJOIN R612 TO DUND AND REJOIN R612 THEN R102 TO G.J. UMKOMAAS RETURN TO UMKOMAAS RANK
12.2	INTERSEC OFF AND TOWNSH HIGHWAY ROSENEA ALLYS GA TO AMAH PICK UP A UP AT WI NOBANTU STORE, T	PICK UP OPPOSITE FONTANA FACTORY, IP, DROP OFF AND PICK UP AT ASHFIELD PANELBEATERS, DROP OFF AND PICK UP ATH T - JUCTION, DROP OFF AND PICK UP ARAGE ON CALENDULA AVENUE. TURN AF LONGWA, DROP OFF AND PICK UP AT UM AT ARENA FACTORY, DROP OFF AND PICK LLOW GLEN STORE, DROP PFF AND PICK J, DROP OFF AND PICK UP AT MTOMBENI.	et pr drop shop p at f at ga roune koma ( up a up at drof as ta)	ROCEED WEST ON MCLEAN STREET. DROP OFF AND PICK UP AT NAIDOOVILLE PING CENTRE. DROP OFF AND PICK UP AT ROSENEATH HEIGHTS. TURN RIGHT AT ARDENIA STREET. DROP OFF AND PICK UP AT D AND PROCEED SOUTH ON OLD MAIN ROAD AS SECONDARY SCHOOL. DROP OFF AND NT GUWAYETHUS STOP. DROP OFF AND PICK I CULUS STOP. DROP OFF AND PICK UP AT P OFF AND PICK UP AT RANK AT SIBIYAS XI RANK VIA ROSENEATH AND CRAIGIEBURN
12.3	UMKOMA	AS TO HULL VALLEY		
	AND DRIV UP AT MC ALLYS GA TURN AR TURN RIG AND NET	VE WEST ON MCLEAN STREET. TURN RIGH OODLEY SPAR, DROP OFF AND PICK UP AT ARAGE, DROP OFF AND PICK UP AT NEW H OUND AND PROCEED TO SANTA ROSA TO GHT ONTO SALEX ROAD, TURN RIGHT ONT	HT ON F MUN HAVEN DWNSH FO IBIZ	ER OF PATTERSON AND BARROW STREET CALENDULA AVENUE, DROP OFF AND PICK IICIPAL OFFICES. DROP OFF AND PICK UP AT N, DROP OFF AND PICK UP AT MIDNIGHT CAFÉ. HIP, TURN RIGHT ONTO NEWTANIA ROAD. ZA ROAD. RANK AT INTERSECTION OF IBOZA PICKING AND DROPPING AT ALL THE STOPS

			<b>transport</b> Department: Transport Province of KwaZulu-Natal			GAZETTE LGKZNG29-2018- OCT REGION: ALL
1)	Ар	plication N	lumber: APP0104737	2)	Gazette Number: LG	KZNG29-2018-OCT
3)	ĪD	plicant: VF NO. 65090 sociation:		4)	Applicant Address: 147 TOMBVILLE GLENWOOD 3201	
5)		isting Lice NO. 66082	nce Holder: BM NDLELA 15502083	6)	Existing Licence Ho 1 MARYVALE ROAD EASTWOOD PIETERMARITZBUR(	
					3201	
7)		pe of appli ERATING	cation: DECEASED TRANSFER AND NEW LICENCE	8)	Operating Licence N LGKZN0403001263	umber:
9)	Ve	hicle Type	: MINIBUS	10)	1 X 14 (SEATED) + 0	(STANDING)
11)	Re	gion: UMG	GUNGUNDLOVU			
12.1		TAMBOVI	LLE TERMINUS TO FREEDOM SQUARE TE	RMINU	JS NO.2 PMB.	
		INWARD	ROUTE.			
		ONTO BIS	MBOVILLE TERMINUS INTO GL11-18,G11-1 SHOPSTOWE ROAD INTO MANNING AVENU TO FREEDOM SQUARE TERMINAS NO.2.			
		OUTWARI	D ROUTE.			
		STREET, INTO MAN	EEWAY SQUARE TERMINUS NO.2 INTO OL LEFT INTO MURPHY STREET, RIGHT INTO INING AVENUE INTO BISHOPSTOWE ROAL OVILLE TERMINUS AT GL11-18	CHUF	RCH STREET, RIGHT I	NTO EAST STREET, LEFT
12.2		GLENWO	OD TERMINUS - LES VAN WYK TO FREEDO	OM SQ	UARE NO.2 PMB.	
		INWARD F	ROUTE.			
			ENWOOD TERMINUS ON LES VAN WYK IN TO EAST STREET, LEFT INTO CHURCH STI			
		OUTWARI	D ROUTE.			
		STREET, I	EEDOM SQUARE TERMINUS NO.2 INTO OL LEFT INTO MURPHY STREET, RIGHT INTO INING AVENUE INTO BISHOPSTOWE ROAI	CHUF	RCH STREET, RIGHT I	NTO EAST STREET, LEFT

		<b>transport</b> Department: Transport Province of KwaZulu-Natal		GAZETTE LGKZNG29-2018- OCT REGION: ALL
1)	Application I	Number: APP0104738	2)	Gazette Number: LGKZNG29-2018-OCT
3)	Applicant: P ID NO. 64030 Association:		4)	Applicant Address: 3C RUSSOM STREET PIETERMARITZBURG KWAZULU-NATAL
				3201
5)	Existing Lice ID NO. NOT /	ence Holder: NOT APPLICABLE APPLICABLE	6)	Existing Licence Holder Address: NOT APPLICABLE
7)	Type of appl	ication: NEW OPERATING LICENCE	8)	Operating Licence Number: NOTAVAILABLE
9)	Vehicle Type	: MINIBUS	10)	1 X 15 (SEATED) + 0 (STANDING)
11)	Region: UMC	GUNGUNDLOVU		
12.1	CHARTER	R SERVICE FROM ZWARTKOP TAXI RANK 1	O PO	INTS WITHIN KZN ONLY.
	NO PICKI	NG UP OR SETTING DOWN OF PASSENGE	RS EN	ROUTE.
12.2	7.1. FROM	I GUBESHE TERMINUS TO SOMME STREE	TRAN	IK ( BELL TO HARVARD) KPH0003.
	INBOUND: FROM GUBESHE TERMINUS, INTO MR139, INTO HILTON, INTO N3, INTO CAREL ORHTMANN ROAD, INTO DISTRICT ROAD, INTO WILSON ROAD, INTO ZEEDERBURGH ROAD WHICH BECOMES MA ROAD, INTO MORLING STREET AND PROCEED TO SOMME STREET RANK. 7.2. FROM SOMME STREET RANK TO GUBESHE. OUTBOUND: FROM SOMME STREET RANK, INTO MAIN ROAD WHICH BECOMES ZEEDERBURGH, INTO			
		SHE TERMINUS.		NROAD, INTO P367 INTO M139 AND PROCEED
12.3	ZWARTK	OP TAXI ASSOCIATION.		
	1.1 FROM	GUBESHE TO RETIEF STREET TERMINAL		
	SWEETW	E FROM GUBESHE TERMINUS INTO AND A ATERS ROAD, INTO SWARTKOP ROAD, IN TO THE RANK AT THE CORNER OF RETIEF	το ΜΑ	YORS WALK ( M80), INTO AND ALONG BERG
	1.2 FROM	RETIEF STREET TERMINAL TO GUBESHE		
	INTO BOO WINSTON	OM STREET, RIGHT INTO RETIEF STREET, I ROAD AND RIGHT INTO MAYORS WALK W ATERS ROAD (M80), INTO M139, INTO ZM1	LEFT VHICH	BECOMES SWARTKOP ROAD AND INTO
12.4	ZAYEKA	TO PIETERMARITZBURG		
	SWEETW		το ΜΑ	ALONG P399 INTO ZM109, INTO MR139, INTO YORS WALK (M80), INTO AND ALONG BERG BERG STREET
	STREET, AND RIGH	RIGHT INTO RETIEF STREET, LEFT INTO V IT INTO MAYORS WALK WHICH BECOMES	ICTOF SWAF	EFT INTO EAST STREET, LEFT INTO BOOM RIA ROAD WHICH BECOMES WINSTON ROAD RTKOP ROAD AND INTO SWEETWATERS ROAD TO ZAYEKA- BHEKIZIZWE SCHOOL (D1132).

		<b>transport</b> Department: Transport <b>Province of KwaZulu-Nat</b> a	al	GAZETTE LGKZNG29-2018- OCT REGION: ALL
12.5	HILTON	COLLEGE TO PIETERMARI	TZBURG	
	INTERSE	CTION AND RIGHT INTO N RCIAL ROAD AND LEFT INT	39, INTO HILTON (QUARRY SHOPPING CE 3, INTO DUNCAN MCKENZIE, AND INTO H O LONGMARKET STREET AND LEFT INTO	YSLOP ROAD, INTO
	STREET,	INTO CHATTERTON ROAD	SQUARE), RIGHT INTO CHURCH STREET, ), INTO THE N3, INTO HILTON (QUARRY SH D TO HILTON COLLEGE; AS PER THE FOR	HOPPING CENTRE),
	HILTON (	TY TERMINAL ( FREEDOM QUARRY SHOPPING CEN FORWARD ROUTE IN REV	SQUARE ), RIGHT INTO CHURCH STREET TRE), RETURN TO HILTON AND PROCEED /ERSE.	, AND LEFT INTO N3, INTO TO HILTON COLLEGE AS
12.6	4.1 FROM	I BHOBHONOMA (D1130)T	D PIETERMARITZBURGH, RETIEF STREET	TERMINAL.
	SWEETW	ATERS ROAD, INTO SWAF	NTO AND ALONG P399 INTO ZM109, INTO I RTKOP ROAD, INTO MAYORS WALK ( M80) RNER OF RETIEF AND BERG STREET.	
	4.2 FROM	I RETIEF STREET TERMIN	AL TO BHOBHONOMA (D1130).	
	INTO BOO	OM STREET, RIGHT INTO F N ROAD AND RIGHT INTO N	T TERMINAL INTO BERG STREET, LEFT IN RETIEF STREET, LEFT INTO VICTORIA RO MAYORS WALK WHICH BECOMES SWART M139, INTO ZM109, INTO P399 AND PROC	AD WHICH BECOMES KOP ROAD AND INTO
12.7	6.1. FRO	M MBUTSHANA (A3683) TO	HILTON HOTEL.	
	INBOUNE	): FROM MBUTSHANA, INT	O P139 AND PROCED TO HILTON HOTEL I	DIRECT.
	6.2. FROM	M HILTON HOTEL TO MBUT	rshana (A3683).	
	ОИТВОИ	ND: FROM HILTON HOTEL,	INTO P 139 AND PROCEED TO MBUTSHA	NA DIRECT.
12.8	5.1 FROM	I EZIBONIVINI TO RETIEF S	STREET TERMINAL.	
	ROAD, IN		) AND ALONG P399 INTO ZM109, INTO MR "O MAYORS WALK ( M80), INTO AND ALON AND BERG STREET.	
	5.2 FROM	I RETIEF STREET TERMIN	AL TO EZIBONIVINI (P142).	
	INTO BOO	OM STREET, RIGHT INTO F N ROAD AND RIGHT INTO N	T TERMINAL INTO BERG STREET, LEFT IN RETIEF STREET, LEFT INTO VICTORIA RO MAYORS WALK WHICH BECOMES SWART M139, INTO ZM109, INTO P399 AND PROC	AD WHICH BECOMES KOP ROAD AND INTO
12.9	INTO SW		NG P399 INTO ZM109, INTO MR139, INTO ORS WALK (M80), INTO AND ALONG BERC G STREET.	
	STREET, AND RIG	TIEF STREET TERMINAL I RIGHT INTO RETIEF STRE HT INTO MAYORS WALK W	NTO BERG STREET, LEFT INTO EAST STR ET, LEFT INTO VICTORIA ROAD WHICH BI HICH BECOMES SWARTKOP ROAD AND I O P399 AND PROCEED TO MBUTSHANA.	ECOMES WINSTON ROAD

			<b>transport</b> Department: Transport Province of KwaZulu-Natal		GAZETTE LGKZNG29-2018- OCT REGION: ALL
1)	Ар	plication N	lumber: APP0104739	2)	Gazette Number: LGKZNG29-2018-OCT
3)	Ю	<b>NO</b> . 68051	B MZOYIYA 85604085 CHESTERVILLE WESTVILLE TA	4)	Applicant Address: 869 SOKHULU ROAD 17 CHESTERVILLE DURBAN KWA ZULU NATAL
					4001
5)			nce Holder: NOT APPLICABLE APPLICABLE	6)	Existing Licence Holder Address: NOT APPLICABLE
7)	Ту	pe of appli	cation: NEW OPERATING LICENCE	8)	Operating Licence Number: LKNKZN0124213
9)	Ve	hicle Type	: MINIBUS TAXI	10)	1 X 9-16 (SEATED) + 0 (STANDING)
11)	Re	gion: DUR	BAN CENTRAL		
12.1		ROUTE 1	A		
	<ul> <li>FROM CHESTERVILLE TOWNSHIP, CHESTERVILLE EXTENSION 1&amp;2 TO DURBAN (TOMATOHALL TAXI RANK)</li> <li>INWARD ROUTE:</li> <li>From Chesterville, Chesterville Extension 2, turn into Ingwenya Road, into Denis Shepstone Road, into Chesterville Extension 1, return along Deni Sheptone Road, turn right into Booth Road, left to Bellair Road right into Umbilo right into Francois Road, turn left into Umbilo Road, turn right into Berea Road (left into Warwick Avenue, right into Alice Street, right into Soldiers' Way, right into Pine Street) OR{ left into West Street, turn left into Aliwal Street, turn left into Pine Street) turn right into Russell Street, turn left into Leopold Street, left into Market Road right into Service Road behind the English Market, to Tomato Hall Taxi Rank and RETURN AS FOLLOWS:</li> <li>From Warwick Avenue (Tomato Hall Taxi Rank) turn left into West Street, turn right into Sydney Road, turn right into Francois Road, left into Bellair Road right into Booth Road, turn left into Denis Shepstone into Chesterville Extension and return along Denis Shepstone Road, into Ngwenya Road, turn left into a Road leading to Chesterville Extension 2 and proceed to Chesterville Township.</li> </ul>				a Road, into Denis Shepstone Road, into rn right into Booth Road, left to Bellair Road right d, turn right into Berea Road (left into Warwick ito Pine Street) OR{ left into West Street, turn left ell Street, turn left into Leopold Street, left into t, to Tomato Hall Taxi Rank and RETURN AS Vest Street, turn right into Sydney Road, turn right , turn left into Denis Shepstone into Chesterville nya Road, turn left into a Road leading to
12.2		ROUTE 3	A		
		Inward Jou From Ches Dennis Sh right into B	sterville Extension 3 into Chesterville Township epstone Road, into Chesterville Extension 1 re ellair Road Taxi Rank on Bellair Road opposit	o, into eturn a	Chesterville Extension 2 into Ngwenya Road, into long Dennis Shepstone turn right into Booth Road,
	and RETURN AS FOLLOWS: From the Taxi Rank on Bellair Road opposite Inkosi Albert Luthuli (Cato Manor) Hospital, right into Bellair Road, left into Booth Road, left into Dennis Shepstone Road into Chesterville Extension reuthr along Dennis Shepstone Road into Ngwenya Road, left into Road leading to Chesterville Extension 2 into Chesterville Township then into Chesterville Extension 3 Taxi Rank.				

		<b>transport</b> Department: Transport Province of KwaZulu-Natal		GAZETTE LGKZNG29-2018- OCT REGION: ALL
12.3	ROUTE 4	В		
	FROM DL	JRBAN TO WESTVILLE PRISON		
	Inward Jo	urney:		
	(N3), left i Rank and From Wes Road, righ	versity Avenue Taxi Rank into Warwick A nto an off-ramp into Spine Road right into RETURN AS FOLLOWS: stville Prison into Spine Road left into on nt into Market Road, right into Service Sta oad into University Avenue Taxi Rank.	Spine Road Extension leading to ramp into the Western Freeway (N	the Westville Prison Taxi 3)Eastbound, into Old Dutch
	IN TERM ASSOCIA ROUTE A 2.1 THE F RECOM 2.2 THAT CENTF ASSOC	ON SPECIFIC TO ROUTE 4 OF SECTION 25(1)(C) THE PERMITS C TION WHO ARE PERMITTED TO OPER S AT20/11/2003 ARE AMENDED AS FC ROUTE TO BE USED IS THAT AS GIVEN MENDATION OF ETHEKWINI MUNICIN NO PICKING UP OR DROPPING AT TH RE OR ON SPINE ROAD,IS PERMITTED CIATION IS AUTHORIZED TO RANK ON E OWNER OF THE PAVILION COMPLE	ATE THE DURBAN PAVILLION/V LLOWS: NAS PER THE PALITY AND IE PAVILLION SHOPPING UNTIL SUCH TIME AS THE THE PAVILLION PROPERTY	
	RANK. 3. THAT WHEN AS REG	THE ASSOCIATION UTILIZES THE UN THIS DECISION IS REVIEWABLE BY TI THE ETHEKWINI MUNICIPALITY HAS I GARDS THE NUMBERS OF VEHICLES UTER DEMAND ON THE ROUTE.	HE BOARD AT THE STAGE MADE RECOMMENDATIONS ARI	E

	<b>transport</b> Department:         Transport         Province of KwaZulu-Natal	GAZETTE LGKZNG29-2018- OCT REGION: ALL
12.4	GENERAL CONDITIONS:	
	1. ON THE INWARD JOURNEY TO TOMATO HALL TAXI RANK NO PASSENGERS MAY BE PICKED UP IN THE CBD AND ON THE RETURN JOURNEY NO PASSENGERS MAY BE SET DOWN IN THE CBD (TAKE CBD BEING BEREA STREET, ALICE STREET, SOLDIERS WAY, PINE STREET, WEST STREET, ALIWAL STREET, RUSSEL STREET, LEOPOLD STREET, SYDNEY ROAD, UMBILO ROAD, PRAUCOIS AND LIKE)	
	2. PICKING UP OF PASSENGERS EN ROUTE IS SUBJECT TO AGREEMENT WITH AFFECTED TAXI ASSOCIATION AS CONTEMPLATED BY SECTION 88 (2) (6) OF ACT 22 OF 2000.	
	3. ON FORWARD JOURNEY NO PASSENGERS MAY BE PICKED UP ALONG WIGGINS ROAD FROM THE CORNER OF WIGGINS AND NEW DUNBAR ROAD (EGGUMENI)UNTIL REACHING BELLAIR ROAD AND ON THE RETURN JOURNEY NO PASSENGERS MAY BE SETDOWN ON THE SAME STRECH OF ROAD.	S
	4. PASSENGERS MAY ONLY BE PICKED OR SET DOWN AT DESIGNATED TAXI STOPS OR TAXI RANK AND BUS RANK OR BUS STOPS MAY NOT BE USED.	
	5. ENTRY OR RANKING ON PRIVATE PROPERTY IS NOT PERMITTED WITHOUT WRITTEN PERMISSION OF THE LANDLORD, A COPY OF WHICH MUST BE SUPPLIED TO THE BOARD.	
	<ol> <li>WITHOUT HAVING ENTERED INTO AN AGREEMENT WITH OTHER OPERATORS ON A COMMON ROUTE, AS CONTEMPLATED BY SECTION 88(2 (B) OF ACT 22 OF 2000, THE PICKING UP OR SETTING DOWN OF PASSENGERS ON SUCH ROUTE IS NOT PERMITTED. A COPY OF SUCH AGREEMENT MUST BE SUPPLIED TO THE BOARD.</li> </ol>	)
	7. AT RANKS, WHETHER ON – STREET OR OFF – STREET, ONLY THE TAXIS THAT CAN BE ACCOMODATED IN THE DEMARCATED AREA MAY OCCUPY THE RANK, EXCESS VEHICLES MUST HOLD ELSEWHERE AT DESIGNATED HOLDING AREAS.	
	8. RANK PERMITS OR LETTERS OF AUTHORITY MUST BE PRODUCED IN RESPECT OF ALL RANKS IN MUNICIPAL AREAS, IN PARTICULAR MAJOR TOWNS AND CITIES AND IN PARTICULAR INTER-PROVINCIAL DESTINATIONS.	
	9. THE ALLOCATION OF ANY ROUTE OR PORTION OF A ROUTE IS SUBJECT TO THE CONDITION THAT IT HAS BEEN APPROVED AND ALLOCATED IN GOOD FAITH AND THAT SUCH ROUTE WILL BE INVALID SHOULD IT TRANSPIRE THAT THE ROUTE OR PORTION THEREOF WILL, OR HAS CAUSED CONFLICT DUE TO IT HAVING BEEN APPROVED BASED ON INCORRECT OR FALSE INFORMATION SUPPLIED TO THE BOARD OR AS A RESULT OF AN ERROR. IN SUCH INSTANCE THE OPERATING LICENCE MUST BE RETURNED TO THE BOARD FOR CORRECTION.	
	10. THE VEHICLE MUST BE COVERED BY MOTOR VEHICLE INSURANCE AS WELL AS PERSONAL LIABILITY INSURANCE	

	<b>transport</b> Department:         Transport         Province of KwaZulu-Natal	GAZETTE LGKZNG29-2018- OCT REGION: ALL
12.5	ROUTE 3 B FROM CHESTERVILLE EXTENSION 1,2&3 TO INKOSI ALBERT LUTHUL INWARD JOURNEY: From Chesterville Extension 3 into Chesterville Township, into Chesterville Dennis Shepstone Road,into Chesterville Extensiopn 1 return along Dennis Road,right into Bellair Road taxi Rank on Bellair Road opposite Inkosi Albert RETURN AS FOLLOWS: From the Taxi Rank on bellair Road opposite Inkosi Albert Luthuli (Cato Ma into into Booth Road,left into Dennis Shepstone Road into Chesterville Extension 2 Chesterville Extension 3 Taxi Rank.	Extension 2 into Ngwenya road ,into s Shepstone turn right into Booth rt Luthuli (Cato Manor)Hospital.and unor) Hospital,right into Bellair Road,left ension return along Dennis Shepstone
12.6	ROUTE 2 B FROM CHESTERVILLE TO DURBAN INWARD JOURNEY From Cherville Extension 3 to Chesterville Township along Mahlathi Road in Ropad,turn right into Wiggins Road,left into Bellair Road,into Jan Smuts Hig left into N3 turn left into Berea Road North,proceed to Old Dutch Road,into right into a Srvice Road behind English Market) into Tomato Hall Taxi Rank from Tomato Hall Taxi rank into Warwick Avenue,turn left into Canongate R (N3),Westbound,turn left into Brickfield Road off-ramp,turn left into Brickfield Highway,turn left into Bellair Road,turn right into Wiggins Road,intoMahlathi Chesterville Township and to Cheserville Extension 3 Taxi Rank.	ghway,turn left into Brickfield Road,turn Alice Street(right into Market Road or and RETURN AS FOLLOWS: Road,proceed the Western Freeway d,turn right into Jan Smuts
12.7	ROUTE 1 B FROM CHESTERVILLE TOWNSHIP, CHERSTERVILLE EXTENSION1&2 TINWARD ROUTE: From Chersterville Extension 2, turn into Ngwenya Road, into Denis Shepston Extension1, return along Dennis Shepstone Road, turn right into Booth Road Road right into Francois Road, turn left into Umbilo Road, turn right into Beree into Alice Street, right into SoldierWay, right into Pine Street.OR {Left into West Street, turn left into Aliwal Street, turn left into Pine Street}, tur intoLeopold, left into Market Road, right into Service Road behind the English RETURN AS FOLLOWS: From Wawick Avenue (Tomato Hall Taxi Rank) turn left into West Street, tur Francois Road, left into Bellair Road, right into Booth Road, turn left into Denn Extension and return along Dennis Shepstone, into Ngwenya Road, turn left Extension 2 and proceed to Chesterville Township. NB:NO PASSENGERS TO BE PICKED ALONG WEST STREET	one Road, into Chesterville d, left into Bellair Road right into Umbilo ea Road (left into Warwick Avenue right m right into Russel Street, turn left h Market to Tomato Hall Taxi and m right into Sydney Road, turn right into nis Shepstone, into Chesterville

## **CONTINUES ON PAGE 130 - PART 2**

This gazette is also available free online at www.gpwonline.co.za



KwaZulu-Natal Province KwaZulu-Natal Provinsie

Isifundazwe saKwaZulu-Natali

## Provincial Gazette • Provinsiale Koerant • Igazethi Yesifundazwe


(Registered at the post office as a newspaper) • (As 'n nuusblad by die poskantoor geregistreer) (Irejistiwee njengephephandaba eposihhovisi)

## PIETERMARITZBURG

Vol. 12

15 NOVEMBER 2018 15 NOVEMBER 2018 15 KULWEZI 2018 No. 2020

PART2 OF 2



			<b>transport</b> Department: Transport Province of KwaZulu-Natal		GAZETTE LGKZNG29-2018- OCT REGION: ALL
1)	Ар	plication N	lumber: APP0104742	2)	Gazette Number: LGKZNG29-2018-OCT
3)	ID As	plicant: BI NO. 53041 sociation: SOCIATIO	55488084 IMBALI UNIT 13 AND 15 TAXI	4)	Applicant Address: P O BOX 2258 PIETERMARITZBURG KWA-ZULU NATAL 3201
5)			nce Holder: NOT APPLICABLE APPLICABLE	6)	Existing Licence Holder Address: NOT APPLICABLE
7)	Ту	pe of appli	cation: NEW OPERATING LICENCE	8)	Operating Licence Number: LKNKZN0119698
9)	Ve	hicle Type	: MINIBUS	10)	1 X 14 (SEATED) + 0 (STANDING)
11)	Re	gion: UMG	SUNGUNDLOVU		
12.1		1. PHASE	4		
		ROUTE: P Sutherland OUTBOUN From (Orig To (Destin ROUTE: P ALTERNA OUTBOUN A.Pieterma Sutherland B.Pieterma Sithole, W C.Pieterma	gin): Phezulu / Nozulu Road Terminus (KPEd ation): Slatter Street Taxi Terminal (KPC0023 Phezulu, N30, Unnamed Road, N20, Return N3 d, Moses Mabhida (Edendale), Langalibalele ( ND gin): Slatter Street Taxi Terminal (KPC0023) ation): Phezulu / Nozulu Road Terminus (KPE Pietermaritz, Pine, Moses Mabhida (Edendale), TE ROUTINGS	3) 60, Phe Longn 50006) Suthe bu Ndle , N30, rger, M Phezr nce Al	narket), Retief, Pietermaritz, Slatter erland, F.J. Sithole,Willowfontein, Nozulu, Phezulu ovu (Loop), Moses Mabhida (Edendale), unnamed, N30, Phezulu loses Mabhida (Edendale), Sutherland, F.J. ulu

		<b>transport</b> Department: Transport Province of KwaZulu-Natal	GAZETTE LGKZNG29-2018- OCT REGION: ALL
12.2	2. STOCK	S PHASE 2,3 & 4	
	INBOUND	:	
		gin): Phezulu / Nozulu Road Terminus (KPE0006) ation): Slatter Street Taxi Terminal (KPC0023)	
		Phezulu, N42, Unnamed Road, Unnamed Road, Return Unnamend Road, N n F.J. Sithole, Sutherland, Moses Mabhida (Edendale), Langalibalele (Long tz, Slatter	
	OUTBOUN	ND:	
	From (Orig To (Destin	gin): Slatter Street Taxi Terminal (KPC0023) ation): Phezulu / Nozulu Road Terminus (KPE0006)	
	ROUTE:Pi	etermaritz, Pine, Moses Mabhida (Edendale), Sutherland, F.J. Sithole, Willo	owfontein, Nozulu, Phezulu
	ALTERNA	TE ROUTINGS	
	OUTBOUN	ND:	
		aritz, West Street Bus / Taxi Stration, West, Jabu Ndlovu (Loop), Moses Ma J, F.J. Sithole, Willowfontein, Nozulu	bhida (Edendale),
		aritz, West Street Bus/Taxi Station, Burger, Moses Mabhida (Edendale), Su ein, Nozulu	therland, F. J. Sithole,
		aritz, West Street Bus/Taxi Station, West, Prince Alfred, Campsdrift, Moses J, F.J. Sithole, Willowfontein, Nozulu	Mabhida (Edendale),

	Dep Trai	ansport partment: nsport vince of KwaZulu-Natal	GAZETTE LGKZNG29-2018- OCT REGION: ALL
12.3	3. PHASE 1		
	INBOUND:		
	From (Origin): To (Destination	Ekuthuleni Road Terminus (KPE0195) ): Slatter Street Taxi Terminal (KPC0023)	
		nuleni, Samela, Phezulu, Nozulu, Samela, Ekuthuleni, Route9, Willowfo ses Mabhida (Edendale), Langalibalele (Longmarket), Retief, Pieterma	
	OUTBOUND:		
	From (Origin): To (Destination	Slatter Street Taxi Terminal (KPC0023) ): Ekuthuleni Road Terminus (KPE0195)	
	ROUTE: Ekuthuleni	Pietermaritz, Pine, Moses Mabhida (Edendale), Sutherland, F.J. Sit	hole, Willowfontein, Route 9,
	ALTERNATE R	ROUTINGS	
	OUTBOUND:		
		West Street Bus / Taxi Station, West, Jabu Ndlovu (Loop), Moses Mal I. Sithole, Willowfontein Route 9, Ekuthuleni	bhida (Edendale),
		West Street Bus / Taxi Station, West, Burger, Moses Mabhida (Edend fontein, Route 9, Ekuthuleni	ale), Sutherland, F.J.
		West Street Bus / Taxi Station, West, Prince Alfred, Campsdrift, Mose I. Sithole, Willowfontein, Route 9, Ekuthuleni	es Mabhida (Edendale),

		transport Department: Transport Province of KwaZulu-Natal	GAZETTE LGKZNG29-2018- OCT REGION: ALL
12.4	4. UNIT 15	;	
	INBOUND	:	
	From (Orig To (Destina		
		Ekuthuleni, Ngcwe, Hlomuka, Ngcwe, Ekuthuleni, Route 9, Q7,Q5,C , Cedar, Q7, Route 9, Willofontein, F.J. Sithole, Sutherland, Moses Mabhida , et), Retief, Pietermaritz, Slatter	
	OUTBOUN	ID:	
	From (Orig To (Destina	jin): Slatter Street Taxi Terminal (KPC0023) ation): Ekuthuleni Road Terminus (KPE0195)	
	ROUTE: Ekuthuleni	Pietermaritz, Pine, Moses Mabhida (Edendale), Sutherland, F.J. Sitho	ole, Willowfontein, Route9,
	ALTERNA	TE ROUTINGS	
	OUTBOUN	ND:	
		aritz, West Street Bus / Taxi Station, West, Jabu Ndlovu (Loop), Moses Mat I, F.J. Sithole, Willowfontein, Route 9, Ekuthuleni	ohida (Edendale),
	Willowfonte C. Pieterm	aritz, West Street Bus/Taxi Station, West, Burger, Moses Mabhida (Edenda ein, Route 9, Ekuthuleni aritz, West Street Bus/Taxi Station, West, Prince Alfred, Campsdrift, Moses I, F.J. Sithole, Willowfontein, Route9, Ekuthuleni	

		<b>transport</b> Department: Transport Province of KwaZulu-Natal		GAZETTE LGKZNG29-2018- OCT REGION: ALL
12.5	5. SHAYAN	IOYA		
	INBOUND:			
	From (Orig To (Destina	in): Phezulu / Nozulu Road Terminu tion): Slatter Street Taxi Terminal (K		
	ROUTE: Edendale,	Phezulu, N30, Siwela, N33, N ongmarket, Retief, Pietermaritz, Slat	31 Phezulu, Nozulu, Willowfontein ter	, F.J. Sithole, Sutherland,
	OUTBOUN	D:		
		ni): Slatter Street Taxi Terminal (KP tion): Phezulu / Nozulu Road Termini		
	ROUTE :	Pietermaritz, Pine, Moses Mabh Willowfontein, Nozulu	ida (Edendale), Sutherland, F.J. S	ithole,
	ALTERNA	E ROUTINGS		
	OUTBOUN	D:		
		ritz, West Street Bus / Taxi Station, V F.J. Sithole, Willofontein, Nozulu	Vest, Jabu Ndlovu (Loop), Moses N	Mabhida (Edendale),
		ritz, West Street Bus / Taxi Station, V F.J. Sithole, Willowfontein, Nozulu	Vest, Prince Alfred, Camsdrift, Moe	eses Mabhida (Edendale),
		ritz, West Street Bus / Taxi Station, V F.J. Sithole, Willofontein, Nozulu	Vest, Prince Alfred, Campsdrift, Mo	oses Mabhida (Edendale),

K			transport			CAZETTE
2			Department:			GAZETTE LGKZNG29-2018-
4	CALOSON KUN		Transport Province of KwaZulu-Natal			OCT REGION: ALL
1)	Ар	plication N	lumber: APP0104753	2)	Gazette Number: LGP	ZNG29-2018-OCT
3)	ID	NO. 81112	M BHENGU 05703082 MOLWENI WYEBANK TAXI ASSOCIATION	4)	Applicant Address: P O BOX 1020 HILLCREST KWAZULU NATAL 3650	
5)		isting Lice NO. 54010	nce Holder: MJ MSOMI 25835088	6)	Existing Licence Hold 90270 INANDA ROAD HILLCREST KWAZULU NATALBR 3650	
7)	Туј	pe of appli	cation: NORMAL TRANSFER	8)	Operating Licence No LGKZN1503000500	umber:
9)	Ve	hicle Type	: MINIBUS	10)	1 X 15 (SEATED) + 0	(STANDING)
, <u> </u>		gion: DUR	BAN WEST			
12.1		MOLWEN	II TO HILLCREST.			
		PROCEED	DLWENI TAXI RANK TURN RIGHT TO INAND O TO A TAXI STOP NEAR BUS TOYOTA ANI ST TAXI RANK AND RETURN TO MOLWENI	D THE	N TURN BACK AT ASH	
12.2		MOLWEN	II TO WATERFALL.			
		TURN RIG	DLWENI TAXI RANK, TURN RIGHT TO INANE GHT TO ROCK ROAD AND THEN TURN RIGH ALL TAXI RANK AND THEN BACK TO MOLW	HT INT	O INANDA ROAD AND	DRIVE INTO
12.3		HILLCRES	ST TO PINETOWN.			
		TURN LEF	LCREST TAXI RANK LEFT INANDA ROAD, I T TO OLD MAIN ROAD AND THEN TURN R XI RANK AND RETURN TO HILLCREST TAX	IGHT <sup>-</sup>	TO ANDERSON ROAD	
12.4		MOLWEN	II TO KLOOF			
		RIGHT IN KLOOF FA	DLWENI TAXI RANK TURN RIGHT TO INAND TO BRIDLE ROAD AND PROCEED PAST KR ALLS ROAD INTO CHURCH ROAD TURN RIG AND RETURN.	ANSK	LOOF NATURE RESEF	RVE PROCEED ON
12.5		MOLWEN	II TO DURBAN AND RETURN			
		INTO M13 BEREA RO UNIVERSI	DLWENI TAXI RANK TURN RIGHT TO INAND AND LEFT INTO N3 AT PARADISE VALLEY DAD NORTH, INTO OLD DUTCH ROAD, TUF TY AVENUE, RIGHT TO LANCERS ROAD, F ED TAXI RANK.	and I Rn Rig	PROCEED INTO DURB GHT INTO MARKET RO	AN, TURN LEFT INTO AD, RIGHT INTO
		RETURN.				
		STREET, I	LLS ROAD TAXI RANK, RIGHT INTO WARV LEFT INTO RUSSEL STREET AND PROCEE TO MOLWENI TAXI RANK ALONG THE SAM	D DIR	ECTLY TO THE WESTI	ERN FREEWAY (N3) AND

	transport         Department:         Transport         Province of KwaZulu-Natal	GAZETTE LGKZNG29-2018- OCT REGION: ALL
12.6	WYEBANK TO NEW GERMANY - PINETOWN AND RETURN FROM WYEBANK TAXI RANK TURN LEFT TO HILLTOP ROAD, AND TU TURN RIGHT INTO HILLTOP ROAD, TURN RIGHT INTO WYEBANK RO, ROAD, THEN CROSS INTO SANDER ROAD AND TURN LEFT INTO CO SHEPSTONE ROAD, RIGHT INTO BLASE ROAD AND TURN RIGHT INT INTO ESCOM ROAD, LEFT VALLEY VIEW ROAD, RIGHT INTO LENNER RIGHT INTO OTTO VOLEK ROAD, THEN PROCEED ON STAPLETON R RIGHT INTO ESCOM ROAD, LEFT INTO SUFFERT STREET, RIGHT INTO OPPENHEIMER STREET, LEFT INTO DEVON ROAD RIGHT INTO OPPE BEVISS ROAD, LEFT INTO CHERRY ROAD, LEFT INTO HENWOOD RO HENWOOD ROAD TO REJOIN CHERRY ROAD, LEFT INTO CHERRY R STREET, RIGHT INTO HALIFAX ROAD TO REJOIN CROMPTON STREE RIGHT INTO SCOTT ROAD, LEFT INTO MANORS ROAD, LEFT INTO GI ON MOODIE STREET, RIGHT INTO HILL STREET THEN JOIN ANDERS ANDERSON ROAD TAXI RANK AND RETURN TO WYBANK ALONG TH	AD, AND TURN LEFT INTO GLAMIS NVENTRY AVENUE AND LEFT INTO O CHELSEA AVENUE AND LEFT ROAD, LEFT INTO FALCON ROAD, OAD, RIGHT INTO OLD MAIN ROAD, O MASON STREET, RIGHT INTO ENHEIMER STREET, RIGHT INTO OAD AND TURN AROUND ON OAD, LEFT INTO CROMPTON ET ALONG CROMPTON STREET, LENUGIE ROAD, THEN PROCEED ON ROAD AND RANK AT
12.7	WYEBANK TO PINETOWN AND RETURN 8.1 FROM WYEBANK TAXI RANK TURN LEFT TO CIRCLE DRIVE, PRO AVENUE AND TURN LEFT INTO DAISY LANE AND TURN RIGHT INTO ALOE AVENUE AND LEFT INTO CHERRY ROAD, AND TURN RIGHT IN WYEBANK ROAD AND TURN RIGHT INTO THUTHUKA DRIVE AND LEF INTO UMUNGA ROAD, LEFT UMUNGA ROAD RIGHT MDONI CRESCEN WYBANK ROAD THEN TURN LEFT INTO GLAMIS ROAD AND TURN RIG CRESCENT AND RIGHT INTO GLAMIS ROAD THEN TURN RIGHT INTO BOHMER ROAD CROSS INTO HIGH STREET, TURN RIGHT INTO CAMF GLENUGIE ROAD AND TURN RIGHT INTO KINGS ROAD AND LEFT IN ANDERSON ROAD TAXI RANK AND RETURN BY THE SAME ROUTE TO	ALMOND AVENUE AND RIGHT INTO TO CIRCLE DRIVE AND RIGHT INTO FT INTO WYEBANK ROAD, RIGHT T, LEFT UMUNGA ROAD, RIGHT GHT INTO GORDON PIRRIE D BOSSE STREET AND RIGHT INTO PBELL ROAD WHICH BECOMES TO ANDERSON ROAD INTO
	8.2 FROM WYBANK TAXI RANK TURN LEFT INTO UMUNGA ROAD, THE CRESCENT AND TURN LEFT INTO UMUNGA ROAD AND LEFT INTO W THUTHUKA DRIVE AND LEFT INTO WYBANK ROAD, THEN LEFT INTO BOSSE STREET, RIGHT INTO BOHMER ROAD THEN CROSS INTO HIG MANORS ROAD AND RIGHT INTO DOONE ROAD, LEFT INTO BEARE D CRESCENT AND RIGHT INTO FERNLEIGH ROAD LEFT INTO TYRONE AND LEFT INTO MANORS ROAD, TURN RIGHT INTO GLENUGIE ROAD ROAD AND LEFT INTO ANDERSON ROAD INTO ANDERSON ROAD TA SAME ROUTE TO WYBANK TAXI RANK.	YBANK ROAD AND RIGHT INTO GLAMIS ROAD, TURN RIGHT INTO H SREET AND RIGHT INTO PRIVE, CROSS TO JOIN FAIRVIEW SPY, RIGHT INTO PADFIELD ROAD AND TURN RIGHT INTO KINGS XI RANK AND RETURN BY THE
	8.3 FROM WYBANK TAXI RANK TURN RIGHT INTO DAHLIA DRIVE, RIG TURN RIGHT INTO ROCK AND TURN RIGHT INTO WYBANK ROAD, RIG TURN RIGHT INTO KRANTZVIEW ROAD AND TURN LEFT INTO EDWIN INTO KLOOFLANDS ROAD AND LEFT INTO BUCKINGHAM ROAD AND RIGHT INTO DAN PIENAAR ROAD, LEFT INTO DOUGLAS ROAD AND T ROAD AND RIGHT INTO IMPANGELE ROAD, TURN LEFT INTO ABELIA ROAD, PROCEED TO WILLINGDON AVENUE TURN RIGHT INTO PIONE MAIN ROAD, AND TURN LEFT INTO VILLAGE ROAD LEFT INTO M13 AN ROAD AND RIGHT INTO ANDERSON ROAD INTO ANDERSON TAXI RA ROUTE TO WYBANK TAXI RANK.	SHT INTO MARIEVALE DRIVE AND N SWALES ROAD AND PROCEED LEFT INTO EMOLWENI ROAD AND URN LEFT INTO KLOOF FALLS ROAD AND RIGHT INTO CHURCH EER ROAD,PROCEED INTO OLD ND TURN LEFT INTO OLD MAIN
12.8	9 WYEBANK AND WESTMEAD AND RETURN FROM WYEBANK TAXI RANK TURN RIGHT INTO FANNIN ROAD, PROU TURN BACK BY THE SAME ROAD AND TURN RIGHT INTO WYEBANK ROAD, TURN LEFT INTO M13 AND RIGHT INTO RICHMOND ROAD, TU HILLCLIMB ROAD INTO GOODWOOD ROAD, PROCEED TO P.M.C. GR ROUTE AND TURN RIGHT INTO HILLCLIMB ROAD, TURN LEFT INTO S KYLAMI ROAD, TURN LEFT INTO CIRCUIT ROAD AND TURN LEFT INT INTO ALBERT ROAD, TURN LEFT INTO WESTMEAD ROAD AND TURN CROSS INTO OLD MAIN ROAD AND TURN RIGHT INTO ANDERSON R RANK AND RETURN TO WYEBANK ALONG THE SAME ROUTE.	ROAD, PROCEED TO PIONEER RN RIGHT TO TRAFFORD ROAD, OUP AND RETURN BY THE SAME SUKUZA ROAD, TURN RIGHT INTO O MALCOLM ROAD, TURN RIGHT I LEFT INTO RICHMOND ROAD,

		<b>transport</b> Department: Transport <b>Province of KwaZulu-Natal</b>		GAZETTE LGKZNG29-2018- OCT REGION: ALL
12.9		K TO DURBAN AND RETURN.		
12.10	SANDER LEFT INTO DURBAN, ROAD,RIO RANK AT RETURN STREET A RANKALO	DLWENI TAXI RANK PROCEED BY WYBA ROAD, TURN LEFT INTO CONVENTRY A D OLD MAIN ROAD, TURN RIGHT INTO S LEFT INTO BEREA ROAD NORTH, PROC GHT INTO UNIVERSITY AVENUE, RIGHT WILLS ROAD TAXI RANK. ALONG WARWICK AVENUE/MARKET RO AND PROCEED DIRECTLY INTO WESTE ING THE SAME ROUTE IN THE OPPOSIT	VENUE, TURN RIGHT INTO SHE TAPLETON ROAD, LEFT INTO I EED TO JOIN OLD DUTCH RO NTO LANCERS LANE, RIGHT II DAD, LEFT INTO WEST STREET RN FREEWAY (N3)AND RETUR	EPSTONE ROAD, TURN M13 JOIN N3 TOWARDS AD, RIGHT INTO MARKET NTO WILLS ROAD AND , LEFT INTO RUSSEL
	FROM MC	DLWENI TAXI RANK TURN RIGHT TO INA ST THEN TURN LEFT TO OLD MAIN ROA I ROAD AND TURN RIGHT TO ANDERSO	D AND LEFT TO M13 PROCEE	D AND TURN LEFT INTO
12.11		ENI TO NEW GERMANY.		
	TURN LEF	DLWENI TAXI RANK TURN RIGHT TO INA T TO M13 AND TURN LEFT TO OLD MA THEN TURN RIGHT TO LAUTH ROAD AN STONE RD. TO NEW GERMANY AND TU	N ROAD IN PINETOWN AND T D TURN LEFT TO CROMPTON	URN LEFT TO GLENUGIE STREET AND THEN LEFT
12.12	3. MOLWE	ENI TO WESTMEAD.		
	TO M13 T	OLWENI TAXI RANK TURN RIGHT TO INA URN RIGHT TO RICHMOND ROAD LEFT XANDER ROAD AND RETURN BY THE S	TO TRAFFORD ROAD LEFT TO	

		<b>transport</b> Department: Transport Province of KwaZulu-Natal			GAZETTE LGKZNG29-2018- OCT REGION: ALL
1)	Application N	Number: APP0104777	2)	Gazette Number: LG	KZNG29-2018-OCT
3)	ID NO. 65030	DSEPH DUMA 95506082 NOT AVAILABLE	4)	Applicant Address: P.O BOX 101 LADYSMITHI 3370	
5)	Existing Lice ID NO. NOT A	nce Holder: NOT APPLICABLE APPLICABLE	6)	Existing Licence Hol NOT APPLICABLE	lder Address:
7)	Type of appli	cation: NEW OPERATING LICENCE	8)	Operating Licence N	umber: NOTAVAILABLE
9)	Vehicle Type	: OTHER	10)	1 X 0 (SEATED)	
11)	Region: UTH	UKELA			
12.1	<ul> <li>11) Region: UTHUKELA</li> <li>12.1 STARTING AT E596 NGAGALO STREET IN EZAKHENI SECTION E PICK UP TWO(2) KIDS PROCEED TO MPUNDULU STREET AND TURN TO SIDEMPE STREET, JOIN KWIBI STREET, TURN TO MATHEBENI STREET 2ND PICK UP ONE(1) KID BEFORE TURNING RIGHT TO A SHORT WAY ROAD (RT1919) JOINING STEVE BIKO ROAD, GO STRAIGHT UP AND TURN LEFT INTO ALBERT LUTHULI ROAD, GO STRAIGHT UP IN BETWEEN THE ROAD DO A 3RD PICK UP OF TWO(2) KIDS, CONTINUE DRIVING AND TURN RIGHT INTO INTSHE ROAD, DO A 4TH PICK UP ONE(1) KID AND JOIN HLOLAMVULA STREET, IN HLOLAMVALA STREET DO A 5TH PICK UP ONE(1) KID. DRIVE STRAIGHT UP AND TURN INTO INDLULAMTHI STREET NEXT TO SAKHELWE HIGH SCHOOL, JOINING ON THE ALBERT LUTHULI ROAD, DO A SHORT DRIVE AND TURN LEFT INTO USIBA STREET, DO 6TH PICK UP OF THREE(3) KIDS, DRIVE AND TURN RIGHT INTO JANKOMO ROAD DRIVE AND TURN LEFT INTO UBUCUBU ROAD, DRIVE AND SHORTLY TURN INTO MTIWANE ROAD, DRIVE STRAIGHT INTO INHLAMVU ROAD, TURN LEFT DOWN INTO BANTWANA ROAD USING RT3567 THEN TURN LEFT GOING UP TO SOMESHE ROAD, DRIVE STRAIGHT AND DO 7TH PICK UP OF TWO(2) KIDS ON THE JOINT BETWEEN ILITWANE AND SOMESHERD STREET, DRIVE STRAIGHT UP AND TURN LEFT INTO RT2982 JOINING THE MAIN ROAD TO TOWN USING PROTEA DRIVE. IN THE ACACAIVILLE DRIVING THOUGH PROTEA ROAD PASSING THE FIRST STOP AND THE HAMS TURN RIGHT INTO THE 2ND STOP SIGN OF FOXGLOVE STREET, DRIVE STRAIGHT UP AND TURN RIGHT INTO JANTHA STREET, DRIVE UP AND TURN LEFT INTO KANDAHAR AVENUE, DRIVE STRAIGHT UP, PASSING THE HAMS, THE TWO(2) STOP SIGNS THEN TURN RIGHT INTO THE 3RD STOP SIGN IN BIRLA ROAD GOING TO ALOE PARK PRIMARY SCHOOL (DROP OFF T WO(2) KIDS), DRIVE DOWN TO CENTENARY ROAD TURNING LEFT PASS THE STOP SIGN INTO AK'S SUPER MARKET, TURN LEFT INTO ARGA STREET PASSING THE FACTORIES, DO A SHORT TURN DRIVE INTO THE RIGHT HAND SIDE AND SHORTLY ON THE LEFT (THEN DO A DROP OFF 4 KIDS) AT ML SULTAN PRIMARY SCHOOL, THEN DRIVE STRAIGHT USING THE SAME ROAD, DO A (DROP OFF 3 KIDS) AT ML SULTAN PRIMARY SCHOOL, THEN DRIVE STRAIGHT USING THE SAME ROAD, DO A (DROP O</li></ul>				

×.	1999				
1					GAZETTE
2		Department: Transport			LGKZNG29-2018- OCT
	ANNOUNCE SALVE	Province of KwaZulu-Natal			REGION: ALL
1)	Application	Number: APP0104786	2)	Gazette Number: LG	KZNG29-2018-OCT
3)	Applicant: E ID NO. 62112		4)	Applicant Address: 265 CHONCO RD	
		ZWARTKOP TAXI ASSOCIATION		PMBURG 3201	
5)	Existing Lice ID NO. 77071	ence Holder: MJ SHEZI 175308082	6)	Existing Licence Hol P.O. BOX 1790 SWEETWATERS PIETERMARITZBURG KWA-ZULU NATAL 3201	
7)	Type of appl	ication: NORMAL TRANSFER	8)	Operating Licence N LGKZN0403002420	umber:
9)	Vehicle Type		10)	1 X 14 (SEATED) + 0	(STANDING)
, <i>'</i>		GUNGUNDLOVU	-1		
12.1	ZWARTK	OP TAXI ASSOCIATION.			
	1.1 FROM	I GUBESHE TO RETIEF STREET TERMINAL			
	INBOUND: FROM GUBESHE TERMINUS INTO AND ALONG P399 INTO ZM109, INTO MR139, INTO SWEETWATERS ROAD, INTO SWARTKOP ROAD, INTO MAYORS WALK ( M80), INTO AND ALONG BERG STREET TO THE RANK AT THE CORNER OF RETIEF AND BERG STREET.				
	1.2 FROM	RETIEF STREET TERMINAL TO GUBESHE			
	OUTBOUND: FROM RETIEF STREET TERMINAL INTO BERG STREET, LEFT INTO EAST STREET, LEFT INTO BOOM STREET, RIGHT INTO RETIEF STREET, LEFT INTO VICTORIA ROAD WHICH BECOMES WINSTON ROAD AND RIGHT INTO MAYORS WALK WHICH BECOMES SWARTKOP ROAD AND INTO SWEETWATERS ROAD (M80), INTO M139, INTO ZM109, INTO P399 AND PROCEED TO GUBESHE TERMINUS.				WHICH BECOMES OP ROAD AND INTO
12.2	HILTON C	COLLEGE TO PIETERMARITZBURG			
	INTERSE	LTON COLLEGE INTO MR139, INTO HILTON CTION AND RIGHT INTO N3, INTO DUNCAN CCIAL ROAD AND LEFT INTO LONGMARKET IK).	MCK	ENZIE, AND INTO HYS	LOP ROAD, INTO
	STREET,	TY TERMINAL ( FREEDOM SQUARE), RIGH INTO CHATTERTON ROAD, INTO THE N3, I TO HILTON AND PROCEED TO HILTON CO	NTO F	IILTON (QUARRY SHC	PPING CENTRE),
	HILTON (	TY TERMINAL ( FREEDOM SQUARE ), RIGH QUARRY SHOPPING CENTRE), RETURN T FORWARD ROUTE IN REVERSE.			
12.3	ZAYEKA <sup>-</sup>	TO PIETERMARITZBURG			
	SWEETW	YEKA-BHEKIZIZWE SCHOOL (D1132), INTO ATERS ROAD, INTO SWARTKOP ROAD, IN TO THE RANK AT THE CORNER OF RETIEF	ΓΟ ΜΑ	YORS WALK (M80), IN	
	STREET, AND RIGI	TIEF STREET TERMINAL INTO BERG STRE RIGHT INTO RETIEF STREET, LEFT INTO V HT INTO MAYORS WALK WHICH BECOMES FO M139, INTO ZM109, INTO P399 AND PRO	ICTOF SWAF	RIA ROAD WHICH BEC	COMES WINSTON ROAD

		<b>transport</b> Department: Transport Province of KwaZulu-Natal		GAZETTE LGKZNG29-2018- OCT REGION: ALL
12.4	4.1 FROM	1 BHOBHONOMA (D1130)TO	PIETERMARITZBURGH, RETIEF STREET	TERMINAL.
	SWEETW	ATERS ROAD, INTO SWART	TO AND ALONG P399 INTO ZM109, INTO N TKOP ROAD, INTO MAYORS WALK ( M80), NER OF RETIEF AND BERG STREET.	
	4.2 FROM	1 RETIEF STREET TERMINA	L TO BHOBHONOMA (D1130).	
	INTO BOO	OM STREET, RIGHT INTO RE N ROAD AND RIGHT INTO M	TERMINAL INTO BERG STREET, LEFT IN ETIEF STREET, LEFT INTO VICTORIA ROA AYORS WALK WHICH BECOMES SWARTA 1139, INTO ZM109, INTO P399 AND PROC	AD WHICH BECOMES KOP ROAD AND INTO
12.5	5.1 FROM	I EZIBONIVINI TO RETIEF ST	IREET TERMINAL.	
	ROAD, IN		AND ALONG P399 INTO ZM109, INTO MR <sup>.</sup> D MAYORS WALK ( M80), INTO AND ALON ND BERG STREET.	
	5.2 FROM	I RETIEF STREET TERMINA	L TO EZIBONIVINI (P142).	
	INTO BOO	OM STREET, RIGHT INTO RE N ROAD AND RIGHT INTO M	TERMINAL INTO BERG STREET, LEFT IN ETIEF STREET, LEFT INTO VICTORIA ROA AYORS WALK WHICH BECOMES SWARTA 1139, INTO ZM109, INTO P399 AND PROC	AD WHICH BECOMES KOP ROAD AND INTO
12.6	6.1. FRO	M MBUTSHANA (A3683) TO H	HILTON HOTEL.	
	INBOUND	): FROM MBUTSHANA, INTO	P139 AND PROCED TO HILTON HOTEL	DIRECT.
	6.2. FRO	M HILTON HOTEL TO MBUTS	SHANA (A3683).	
	-		NTO P 139 AND PROCEED TO MBUTSHA	
12.7	7.1. FROM	M GUBESHE TERMINUS TO	SOMME STREET RANK ( BELL TO HARVA	RD) KPH0003.
	ROAD, IN	ITO DISTRICT ROAD, INTO V	JS, INTO MR139, INTO HILTON, INTO N3, VILSON ROAD, INTO ZEEDERBURGH RO/ PROCEED TO SOMME STREET RANK.	
	7.2. FRO	M SOMME STREET RANK TO	) GUBESHE.	
	WILSON		RANK, INTO MAIN ROAD WHICH BECOM O CAREL OHRTMANN ROAD, INTO P367	
12.8	INTO SW	BUTSHANA, INTO AND ALON ARTKOP ROAD, INTO MAYC RNER OF RETIEF AND BERG	IG P399 INTO ZM109, INTO MR139, INTO S RS WALK (M80), INTO AND ALONG BERG STREET.	SWEETWATERS ROAD, STREET TO THE RANK AT
	STREET, AND RIGI	ETIEF STREET TERMINAL IN RIGHT INTO RETIEF STREE HT INTO MAYORS WALK WH	TO BERG STREET, LEFT INTO EAST STR T, LEFT INTO VICTORIA ROAD WHICH BE IICH BECOMES SWARTKOP ROAD AND II P399 AND PROCEED TO MBUTSHANA.	ECOMES WINSTON ROAD

1) 3)	Applicant: N ID NO. 68010	CLERMONT AND KWADABEKA TAXI	2) 4)	GAZETTE LGKZNG29-2018- OCT REGION: ALL Gazette Number: LGKZNG29-2018-OCT Applicant Address: 6 GREENFIELDS CRESCENT ASHLEY PINETOWN
5)		ence Holder: KHUZWAYO KHUZWAYO	6)	3616 Existing Licence Holder Address: 6 GREENFIELDS CRESCENT ASHLEY PINETOWN 3616
7)		ication: DECEASED TRANSFER AND NEW LICENCE AND CONVERSION	8)	Operating Licence Number: 1264064
9) 11)	Vehicle Type Region: DUR		10)	1 X 15 (SEATED) + 0 (STANDING)
12.1	<b>`</b>	NT TO WESTMEAD		
	<ul> <li>FROM CLERMONT TAXI RANK TURN INTO CLERMONT ROAD JOIN POSSELT ROAD JOIN SHEPSTONE ROAD, TURN RIGHT INTO CROMPTON STREET, TURN RIGHT INTO LAUGHT STREET, TURN LEFT INTO GLENUGIE ROAD, TURN LEFT INTO OLD MAIN ROAD, JOIN RICHMOND ROAD, TURN RIGHT INTO TRAFFORD ROAD JOIN GOODWOOD ROAD, TURN LEFT INTO MAHOGANY ROAD A TO A DESIGNATED TAXI STOP AND RETURN ALONG THE SAME ROUTE TO CLERMONT TAXI RANK.</li> <li>FROM CLERMONT TAXI RANK TURN RIGHT INTO CLERMONT ROAD JOIN POSSELT ROAD JOIN SHEPSTONE ROAD, TURN RIGHT INTO CROMPTON STREET, TURN RIGHT INTO LAUTH STREET, TURN LEFT INTO GLENUGIE ROAD, TURN RIGHT INTO COLD MAIN ROAD JOIN RICHMOND ROAD, TURN RIGHT INTO TRAFFORD ROAD JOIN HILLCLIMB ROAD TO MONZA TO A DESIGNATED TAXI STOP AND RETURN TO CLERMONT TAXI RANK ALONG THE SAME ROUTE.</li> <li>FROM CLERMONT TAXI RANK TURN RIGHT INTO CLERMONT ROAD JOIN POSSELT ROAD SHEPSTONE ROAD, TURN RIGHT INTO CROMPTON STREET, TURN RIGHT INTO LAUTH STREET, TURN TO CLERMONT TAXI RANK ALONG THE SAME ROUTE.</li> <li>FROM CLERMONT TAXI RANK TURN RIGHT INTO CLERMONT ROAD JOIN POSSELT ROAD SHEPSTONE ROAD, TURN RIGHT INTO CROMPTON STREET, TURN RIGHT INTO LAUTH STREET, TURN LEFT INTO GLENUGIE ROAD TURN RIGHT INTO OLD MAIN ROAD JOIN RICHMOND ROAD, TURN RIGHT INTO ALEXANDER ROAD, TURN RIGHT INTO OLD MAIN ROAD JOIN RICHMOND ROAD, TURN RIGHT INTO ALEXANDER ROAD, TURN RIGHT INTO OLD MAIN ROAD JOIN RICHMOND ROAD, TURN RIGHT INTO ALEXANDER ROAD, TURN RIGHT INTO OLD MAIN ROAD JOIN RICHMOND ROAD, TURN RIGHT INTO ALEXANDER ROAD, TURN LEFT TO MALCOLM ROAD, TURN RIGHT INTO CIRCUIT ROAD, TURN RIGHT</li> </ul>			GHT INTO LAUGHT STREET, TURN LEFT INTO N RICHMOND ROAD, TURN RIGHT INTO NTO MAHOGANY ROAD A TO A DESIGNATED LERMONT TAXI RANK. ONT ROAD JOIN POSSELT ROAD JOIN ET, TURN RIGHT INTO LAUTH STREET, TURN N ROAD JOIN RICHMOND ROAD, TURN RIGHT A TO A DESIGNATED TAXI STOP AND RETURN ONT ROAD JOIN POSSELT ROAD SHEPSTONE GHT INTO LAUTH STREET, TURN LEFT INTO N RICHMOND ROAD, TURN RIGHT INTO
12.2	ALONG THE SAME ROUTE TO CLERMONT TAXI RANK.			

	<b>transport</b> Department:         Transport         Province of KwaZulu-Natal	GAZETTE LGKZNG29-2018- OCT REGION: ALL
12.3	CLERMONT TO DURBAN AND RETURN FROM CLERMONT TAXI RANK TURN RIGHT INTO CLERMONT ROAD, INTO OTTO VOLEK ROAD JOIN STAPLETON ROAD, TURN RIGHT INT WAY, TURN RIGHT INTO GREY STREET, TURN LEFT INTO WEST STF STREET, TURN LEFT INTO PINE STREET, TURN RIGHT INTO RUSSEI LEOPOLD STREET, JOIN MARKET STREET, UNIVERSITY AVENUE TU WARWICK AVENUE AND RETURN WITH WARWICK AVENUE, TURN L ONTO N3 OFF RAMP AND USE SAME ROUTE TO CLERMONT TAXI R	O M13 JOIN N3, WESTERN FREE REET, TURN LEFT INTO ALIWAL LL STREET, TURN LEFT INTO JRN RIGHT INTO RANK NO.231 .EFT INTO CANNONGATE ROAD
12.4	CLERMONT TO PINETOWN AND RETURN. 9.A. FROM CLERMONT TAXI RANK TURN RIGHT INTO CLERMONT RO SHEPSTONE ROAD, TURN RIGHT INTO CROMPTON STREET, TURN LEFT INTO GLENUGIE ROAD JOIN MOODIE STREET, TURN RIGHT IN TAXI RANK.	RIGHT INTO UNION LANE, TURN
	RETURN. FROM HILL STREET TURN LEFT INTO MOODIE STREET JOIN GLENU LAUTH STREET, TURN LEFT INTO CROMPTON STREET, TURN LEFT POSSELT ROAD JOIN CLERMONT ROAD TURN RIGHT INTO NORTH	INTO SHEPSTONE ROAD JOIN
12.5	FROM UNIVERSITY AVENUE TAXI RANK INTO WARWICK AVENUE, LI INTO WESTERN FREEWAY (N3) LEFT INTO OFF- RAMP TO SPINE RC INTO SPINE ROAD EXT. LEADING TO THE WESTVILLE PRISON. FRO INTO SPINE ROAD, TURN TO N3, JOIN WESTERN FREE WAY, TURN UNIVERSITY AVENUE TURN RIGHT TO RANK NO.231 WARWICK AVE	DAD ALONG SPINE ROAD, RIGHT M WESTVILLE PRISON TURN LEFT RIGHT TO MARKET STREET,
12.6	FROM RANK NO. 231 TAKING CANNONGATE ROAD OFF-RAMP, JOIN UNDERWOOD ROAD TURN INTO CAVERSHAME TURN LEFT INTO RA HILL STREET AND INTO HILL STREET TAXI RANK AND RETURN ALO	AILWAY STREET TURN LEFT INTO
12.7	CLERMONT TO DURBAN AND RETURN FROM CLERMONT TAXI RAN ROAD TURN LEFT INTO OTTO VOLEK ROAD JOIN STAPLETON ROAD WESTERN FREE WAY TURN RIGHT INTO GREY STREET TURN LEFT INTO ALIWAL STREET TURN LEFT INTO PINE STREET, TURN RIGHT INTO LEOPOLD, JOIN MARKET STREET, UNIVERSITY AVENUE TURN WARWICK AVENUE AND RETURN WITH WARWICK AVENUE TURN LE N3 OFF RAMP AND USE SAME ROUTE TO CLERMONT TAXI RANK.	D, TURN RIGHT INTO M13 JOIN N3, INTO WEST STREET TURN LEFT INTO RUSSEL STREET, TURN LEFT I RIGHT INTO RANK NO. 231
12.8	CLERMONT TO WESTMEAD AND RETURN FROM CLERMONT TAXI R ROAD JOIN POSSELT ROAD SHEPSTONE ROAD, TURN RIGHT INTO INTO LAUGHT STREET TURN LEFT INTO GLENUGIE ROAD, TURN LE RICHMOND ROAD, TURN RIGHT INTO TRAFFORD ROAD JOIN GOOD MAHOGANY ROAD A TO A DESIGNATED TAXI STOP AND RETURN AI CLERMONT TAXI RANK. (II)CLERMONT TO WESTMEAD/ METROFILE TAXI RANK TURN RIGHT INTO CLERMONT ROAD JOIN POSSELT RO RIGHT INTO CROMPTON STREET TURN RIGHT INTO LAUGHT STREE ROAD TURN RIGHT INTO OLD MAIN ROAD JOIN RICHMOND ROAD T JOIN HILLCLIMB ROAD TO MONZA ROAD TO A DESIGNATED TAXI ST TAXI RANK ALONG THE SAME ROUTE. (III) CLERMONT TO WESTME CLERMONT TAXI RANK TURN RIGHT INTO CLERMONT ROAD JOIN P ROAD TURN RIGHT INTO CROMPTON STREET TURN RIGHT INTO LA GLENUGIE ROAD TURN RIGHT INTO OLD MAIN ROAD JOIN RICHMON ALEXANDER ROAD TURN RIGHT INTO OLD MAIN ROAD JOIN RIGHT INTO LANK ROAD TURN LEFT TO MALCOLM ROAD TURN RIGHT IN INTO CLARK ROAD TURN LEFT INTO ALEXANDER ROAD TO A DESIG ALONG THE SAME ROUTE TO CLERMONT TAXI RANK.	CROMPTON STREET TURN RIGHT EFT INTO OLD MAIN ROAD, JOIN WOOD ROAD, TURN LEFT INTO LONG THE SAME ROUTE TO AND RETURN FROM CLERMONT AD JOIN SHEPSTONE ROAD TURN ET TURN LEFT INTO GLENUGIE URN RIGHT INTO TRAFFORD ROAD TOP AND RETURN TO CLERMONT AD/BAKERY AND RETURN FROM POSSELT ROAD JOIN SHEPSTONE AUGHT STREET TURN LEFT INTO ND ROAD TURN RIGHT INTO ITO CIRCUIT ROAD TURN RIGHT
12.9	FROM CLERMONT TAXI RANK TURN RIGHT INTO CLERMONT ROAD SHEPSTONE ROAD, TURN RIGHT INTO CROMPTON STREET, TURN LEFT INTO GLENUGIE ROAD JOIN MOODIE, TURN RIGHT INTO HILL RANK AND RETURN WITH HILL STREET TURN LEFT INTO MOODIE S RIGHT INTO LAUGHT STREET, TURN LEFT INTO CROMPTON STREE ROAD JOIN POLSSELT ROAD CLERMONT ROAD JOIN CLERMONT RO CLERMONT TAXI RANK.	RIGHT INTO UNION LANE, TURN STREET INTO HILL STREET TAXI STREET JOIN GLENUGIE ROAD TURN ET, TURN LEFT INTO SHEPSTONE



HOSTEL TAXI RANK.

transport

GAZETTE LGKZNG29-2018-

ОСТ

Province of KwaZulu-Natal **REGION: ALL** 12.10 KWA-DABEKA A TO DURBAN AND RETURN FROM KWA-DABEKA A TAXI RANK, PASSING KK HOSTEL TURN LEFT INTO NORTH ROAD, TURN RIGHT INTO 3RD AVENUE JOIN DINKELMAN ROAD, JOINING OTTO VOLEK ROAD, JOIN STAPLETON ROAD, JOIN M13, JOIN N3 TURN RIGHT INTO WESTERN FREEWAY, TURN RIGHT INTO GREY STREET TURN LEFT INTO WEST STREET, TURN LEFT INTO ALIWAL STREET, TURN LEFT INTO PINE STREET, TURN RIGHT INTO RUSSEL STREET, TURN LEFT INTO LEOPOLD STREET, TO CITY MARKET, UNIVERSITY AVENUE TURN RIGHT INTO RANK NO. 231 WARWICK AVENUE AND RETURN WITH WARWICK AVENUE TURN LEFT INTO CANNONGATE ROAD ALONG N3 OFF RAMP AND USING THE SAME ROUTE IN THE OPPOSITE DIRECTION AND PROCEED TO KWA-DABEKA "A" TAXI RANK. FROM KWA-DABEKA A TAXI RANK, PASSING KK HOSTEL TURN LEFT INTO NORTH ROAD, TURN RIGHT 12.11 INTO 3RD AVENUE JOIN DINKELMAN ROAD, JOINING OTTO VOLEK ROAD, JOIN STAPLETON ROAD, JOIN M13, JOIN N3 TURN RIGHT INTO WESTERN FREEWAY, TURN RIGHT INTO GREY STREET TURN LEFT INTO WEST STREET, TURN LEFT INTO ALIWAL STREET, TURN LEFT INTO PINE STREET, TURN RIGHT INTO RUSSEL STREET, TURN LEFT INTO LEOPOLD STREET, TO CITY MARKET, UNIVERSITY AVENUE TURN RIGHT INTO RANK NO. 231 WARWICK AVENUE AND RETURN WITH WARWICK AVENUE TURN LEFT INTO CANNONGATE ROAD ALONG N3 OFF RAMP AND USING THE SAME ROUTE IN THE OPPOSITE DIRECTION AND PROCEED TO KWA-DABEKA "A" TAXI RANK. 12.12 KWA-DABEKA D TO DURBAN AND RETURNFROM KWA-DABEKA D TAXI RANK, PASSING KWA-DABEKA CLINIC TURN RIGHT INTO NORTH ROAD TURN RIGHT INTO 3RD AVENUE JOIN DINKELMAN ROAD, JOIN OTTO VOLEK ROAD JOIN STAPLETON ROAD, TURN LEFT TO M13 JOIN WESTERN FREE WAY, TURN RIGHT INTO GREY STREET TURN LEFT INTO WEST STREET TURN LEFT INTO ALIWAL STREET TURN LEFT INTO PINE STREET, TURN RIGHT INTO RUSSEL STREET TURN LEFT INTO LEOPOLD STREET TURN RIGHT INTO CITY MARKET UNIVERSITY AVENUE TURN RIGHT INTO RANK NO.231 WARWICK AVENUE AND RETURN WITH WARWICK AVENUE TURN LEFT INTO CANNONGATE ROAD ALONG N3 OFF RAMP AND USING THE SAME ROUTE IN THE OPPOSITE DIRECTION AND PROCEED TO KWA-DABEKA "D" TAXI RANK. BKK HOSTEL TO DURBAN 12.13 FROM KK TAXI RANK TURN LEFT INTO NORTH ROAD TURN RIGHT INTO 12TH STREET JOIN DINKELMAN ROAD OTTO VOLEK ROAD JOIN STAPLETON ROAD TURN RIGHT INTO M13 JOIN N3 TURN RIGHT INTO WESTERN FREEWAY, TURN RIGHT INTO GREY STREET TURN LEFT INTO WEST STREET TURN LEFT INTO ALIWAY STREET TURN LEFT INTO PINE STREET, TURN RIGHT INTO RUSSEL STREET, TURN LEFT INTO LEOPOLD STREET, TO CITY MARKET, UNIVERSITY AVENUE TURN RIGHT INTO RANK NO.231/ WARWICK AVENUE AND RETURN AND RETURN WITH WARWICK AVENUE TURNING LEFT INTO CANNONGATE ROAD ALONG N3 OFF RAMP AND USING THE SAME ROUTE PROCEEDING TO KK HOSTEL TAXI RANK 12.14 KWADABEKA D TO DURBAN AND RETURN FROM KWADABEKA D TAXI RANK, PASSING KWADABEKA CLINIC TURN RIGHT INTO NORTH ROAD. TURN RIGHT INTO 3RD AVENUE, JOIN DINKLEMAN ROAD, JOIN OTTO VOLEK ROAD, JOIN STAPLETON ROAD, TURN LEFT TO M13, JOIN N3, WESTERN FREE WAY, TURN RIGHT INTO GREY STREET, TURN LEFT INTO WEST STREET, TURN LEFT INTO ALIWAL STREET, TURN LEFT INTO PINE STREET, TURN RIGHT INTO RUSSEL STREET, TURN LEFT INTO LEOPOLD STREET, TURN RIGHT INTO CITY MARKET, UNIVERSITY AVENUE, TURN RIGHT INTO RANK NO. 231 WARWICK AVENUE AND RETURN WITH WARWICK AVENUE, TURN LEFT INTO CANNONGATE ROAD ALONG N3 OFF RAMP AND USING THE SAME ROUTE IN THE OPPOSITE DIRECTION AND PROCEED TO KWADABEKA D TAXI RANK. 12.15 KK HOSTEL TO DURBAN AND RETURN FROM KK TAXI RANK TURN LEFT INTO NORTH ROAD, TURN RIGHT INTO 12TH STREET JOIN DINKELMAN ROAD JOIN OTTO VOLEK ROAD, JOIN STAPLETON ROAD, TURN RIGHT INTO M13 JOIN N3. TURN RIGHT INTO WESTERN FREEWAY, TURN RIGHT INTO GREY STREET, TURN LEFT INTO WEST STREET, TURN LEFT INTO AILWAL STREET, TURN LEFT INTO PINE STREET, TURN RIGHT INTO RUSSEL STREET, TURN LEFT INTO LEOPOLD STREET, TO CITY MARKET, UNIVERSITY AVENUE, TURN RIGHT INTO RANK NO. 231/ WARWICK AVENUE AND RETURN WITH WARWICK AVENUE TURNING LEFT INTO CANNONGATE ROAD ALONG N3 OFF RAMP AND USING THE SAME ROUTE PROCEEDING TO KK



transport

Department: Transport **Province of KwaZulu-Natal** 



## **REGION: ALL**

12.16 BKK HOSTEL TO WESTMEAD / MOTAALA FARM FROM KK TAXI RANK TURN LEFT INTO NORTH ROAD. TURN RIGHT INTO 12TH STREET, JOIN DINKELMAN ROAD TURN RIGHT INTO SHEPSTONE ROAD TURN LEFT INTO CROMPTON STREET TURN RIGHT INTO LAUTH STREET TURN LEFT INTO GLENUGIE ROAD TURN RIGHT INTO OLD MAIN ROAD, RICHMOND ROAD TURN RIGHT INTO TRAFFORD STREET JOIN GOODWOOD ROAD TURN LEFT INTO MAHOGANY ROAD TO A DESIGNATED TAXI STOP AND RETURN ALONG THE SAME ROUTE TO KK TAXI RANK. (11) KK TO WESTMEAD / METROFILE FROM KK TAXI RANK TURN LEFT INTO NORTH ROAD TURN RIGHT INTO 12TH STREET JOIN DINKELMAN ROAD TURN RIGHT INTO SHEPSTONE ROAD TURN RIGHT INTO CROMPTON STREET TURN RIGHT INTO LAUGHT STREET TURN LEFT INTO GLENUGIE ROAD TURN RIGHT INTO OLD MAIN ROAD RICHMOND ROAD TURN RIGHT INTO TRAFFORD STREET JOIN HILLCLIMB ROAD TO MONZA ROAD TO A DESIGNATED TAXI STOP AND RETURN ALONG THE SAME ROUTE TO KK TAXI RANK. (111) KK TO WESTMEAD / BAKERYFROM KK TAXI RANK TURN LEFT INTO NORTH ROAD, TURN RIGHT INTO 3RD AVENUE JOIN DINKELMAN ROAD TURN RIGHT INTO SHEPSTONE ROAD TURN RIGHT INTO CROMPTON STREET TURN RIGHT INTO LAUGHT ROAD, TURN LEFT INTO GLENUGIE ROAD, TURN RIGHT INTO OLD MAIN ROAD RICHMOND ROAD TURN RIGHT INTO ALEXANDE ROAD, TURN LEFT INTO MALCOM ROAD TURN RIGHT INTO CIRCUIT ROAD TURN RIGHT INTO CLARK ROAD TURN LEFT INTO ALEXANDER ROAD TO A DESIGNATED TAXI STOP AND RETURN ALONG THE SAME ROUTE TO KK TAXI RANK. 12.17 KWA-DABEKA A TO PINETOWN AND RETURN FROM KWA-DABEKA A TAXI RANK, PASSING KK HOSTEL TURN LEFT INTO NORTH ROAD, TURN LEFT INTO 3RD AVENUE, JOINING DINKELMAN ROAD, TURN RIGHT INTO SHEPSTONE ROAD, TURN RIGHT INTO CROMPTON STREET, TURN RIGHT INTO UNION LANE, TURN LEFT INTO GLENUGIE ROAD JOINING MOODIE STREET, TURN LEFT INTO HILL STREET, INTO HILL STREET TAXI RANK AND RETURN WITH HILL STREET, TURN LEFT INTO MOODIE STREET JOIN STREET JOIN GLENUGIE ROAD TURN RIGHT INTO LAUTH STREET, TURN LEFT INTO CROMPTON STREET. TURN LEFT INTO SHEPSTONE ROAD TURN RIGHT INTO DINKELMAN ROAD TURN LEFT INTO NORTH ROAD, AND PROCEED TO KWA-DABEKA "A" TAXI RANK. 12.18 KWA-DABEKA D TO PINETOWN AND RETURN FROM KWA-DABEKA D TAXI RANK. PASSING KWA-DABEKA CLINIC TURN RIGHT INTO NORTH ROAD, TURN RIGHT INTO 3RD AVENUE JOIN DINKELMAN ROAD, TURN RIGHT INTO SHEPSTONE ROAD, TURN RIGHT CROMPTON STREET, TURN RIGHT INTO UNION LANE, TURN LEFT INTO GLENUGIE ROAD JOIN MOODIE STREET, TURN RIGHT INTO HILL STREET, INTO HILL TAXI RANK AND RETURN WITH HILL STREET, TURN LEFT INTO MOODIE STREET JOIN GLENUGIE ROAD, TURN RIGHT INTO LAUTH STREET, TURN LEFT INTO CROMPTON STREET, TURN LEFT INTO SHEPTONE ROAD, TURN RIGHT INTO DINKELMAN ROAD, TURN LEFT INTO 1ST AVENUE LEFT INTO NORTH ROAD AND PROCEED TO KWA-DABEKA "D" TAXI RANK 12.19 BKK HOSTEL TO PINETOWN FROM KK RANK TURN LEFT INTO NORTH ROAD TURN RIGHT INTO 12TH STREET JOIN DINKELMAN ROAD TURN RIGHT INTO SHEPSTONE ROAD TURN RIGHT INTO CROMPTON STREET TURN RIGHT INTO UNION LANE TURN LEFT INTO GLENUGIE ROAD JOIN MOODIE STREET TURN LEFT INTO HILL STREET INTO HILL STREET TAXI RANK AND RETURN WITH HILL STREET TURN LEFT INTO MOODIE STREET JOIN GLENUGIE ROAD TURN RIGHT INTO LAUTH STREET TURN LEFT INTO CROMPTON STREET TURN LEFT INTO SHEPSTONE ROAD TURN RIGHT INTO DUNKELMAN ROAD TURN RIGHT INTO 1ST AVENUE TURN LEFT INTO NORTH ROAD TURN RIGHT INTO AND INTO KK TAXI RANK. 12.20 FROM KWADABEKA A TAXI RANK, PASSING KK HOSTEL TURN LEFT INTO NORTH ROAD, TURN LEFT INTO 3RD AVENUE JOINING DINKELMAN ROAD, TURN RIGHT INTO SHEPSTONE ROAD, TURN RIGHT INTO CROMPTON STREET, TURN RIGHT INTO UNION LANE, TURN LEFT INTO GLENUGIE ROAD JOINING MOODIE STREET, TURN LEFT INTO HILL STREET, INTO HILL STREET TAXI RANK AND RETURN WITH HILL STREET, TURN LEFT INTO MOODIE STREET JOIN GLENUGIE ROAD TURN RIGHT INTO LAUTH STREET. TURN LEFT INTO CROMPTON STREET. TURN LEFT INTO SHEPSTONE ROAD TURN RIGHT INTO DINKELMAN ROAD TURN LEFT INTO NORTH ROAD, AND PROCEED TO KWA-DABEKA A TAXI RANK. 12.21 FROM KWA DABEKA, D TAXI RANK, PASSING KWA- DABEKA CLINIC TURN RIGHT INTO NORTH ROAD. TURN RIGHT INTO 3RD AVENUE JOIN DINKELMAN ROAD, TURN RIGHT INTO SHEPSTONE ROAD, TURN RIGHT INTO CROMPTON STREET, TURN RIGHT INTO UNION LANE, TURN LEFT INTO GLENUGIE ROAD JOIN MOODIE STREET, TURN RIGHT INTO HILL STREET, INTO HILL TAXI RANK AND RETURN WITH HILL STREET, TURN LEFT INTO MOODIE STREET JOIN GLENUGIE ROAD, TURN RIGHT INTO LAUTH STREET, TURN LEFT INTO CROMPTON STREET, TURN LEFT INTO SHEPSTONE ROAD, TURN RIGHT INTO DINKELMAN ROAD, TURN LEFT INTO 1ST AVENUE, LEFT INTO NORTH ROAD AND PROCEED TO KWA DABEKA "D" TAXI RANK 12.22 FROM KK RANK TURN LEFT INTO NORTH ROAD, TURN RIGHT INTO 12TH STREET, JOIN DINKELMAN ROAD, TURN RIGHT INTO SHEPSTONE ROAD, TURN RIGHT INTO CROMPTON STREET, TURN RIGHT INTO UNION LANE. TURN LEFT INTO GLENUGIE ROAD. JOIN MOODIE STREET. TURN LEFT INTO HILL STREET INTO HILL STREET TAXI RANK AND RETURN WITH HILL STREET, TURN LEFT INTO MOODIE STREET, JOIN GLENUGIE ROAD, TURN RIGHT INTO LAUTH STREET, TURN LEFT INTO CROMPTON STREET, TURN LEFT INTO SHEPSTONE ROAD, TURN RIGHT INTO DINKELMAN ROAD, TURN RIGHT INTO 1ST AVENUE, TURN LEFT INTO NORTH ROAD, TURN RIGHT INTO AND INTO KK TAXI RANK.

	transport         Department:         Transport         Province of KwaZulu-Natal	GAZETTE LGKZNG29-2018- OCT REGION: ALL
12.23	FROM KK TAXI RANK TURN LEFT INTO NORTH ROAD, TURN RIGHT INTO 12 DINKELMAN ROAD, TURN RIGHT INTO SHEPSTONE ROAD, TURN LEFT INTO RIGHT INTO LAUTH STREET, TURN LEFT INTO GLENUGIE ROAD, TURN RIG RICHMOND ROAD, TURN RIGHT INTO TRAFFORD STREET, JOIN GOODWOO MAHOGANY ROAD TO A DESIGNATED TAXI STOP AND RETURN ALONG TH RANK.	O CROMPTON STREET, TURN GHT INTO OLD MAIN ROAD, OD ROAD, TURN LEFT INTO
	FROM KK TAXI RANK TURN LEFT INTO NORTH ROAD, TURN RIGHT INTO 12 DINKELMAN ROAD, TURN RIGHT INTO SHEPSTONE ROAD, TURN RIGHT INTO CROMPTO INTO LAUGHT STREET, TURN LEFT INTO GLENUGIE ROAD, TURN RIGHT IN RICHMOND ROAD, TURN RIGHT INTO TRAFFORD STREET JOIN HILLCLIMB A DESIGNATED TAXI STOP, AND RETURN ALONG THE SAME ROUTE TO KK	ON STREET, TURN RIGHT ITO OLD MAIN ROAD, ROAD, TO MONZA ROAD TO
	FROM KK TAXI RANK TURN LEFT INTO NORTH ROAD, TURN RIGHT INTO 3F ROAD, TURN RIGHT INTO SHEPSTONE ROAD, TURN RIGHT INTO CROMPTO INTO LAUGHT ROAD, TURN LEFT INTO GLENUGIE ROAD, TURN RIGHT INTO RICHMOND ROAD, TURN RIGHT INTO ALEXANDER ROAD, TURN LEFT INTO RIGHT INTO CIRCUIT ROAD, TURN RIGHT INTO CLARK ROAD, TURN LEFT U A DESIGNATED TAXI STOP, AND RETURN ALONG THE SAME ROUTE TO KK	ON STREET, TURN RIGHT O OLD MAIN ROAD, MALCOM ROAD, TURN JNTO ALEXANDER ROAD TO
12.24	FROM CLERMONT TAXI RANK WITHIN THE PROVINCE OF KZN ONLY.NO PIO OF PASSENGERS EN ROUTE.	CKING OR SETTING DOWN
12.25	EMTSHEBHENI PICK UP POINTS. PICK UP POINT ONE. FROM EMTSHEBHENI TAXI RANK ON M25 PROCEED TO P138 LEFT TO KING PROCEED TO NAMIBIA FROM NAMIBIA BACK TO BHEKUZULU ROAD, JOIN F AND BACK EMTSHEBHENI TAXI RANK.	,
	PICK UP POINT TWO. FROM EMTSHEBHENI TAXI RANK ON M25,STRAIGHT TO P138, LEFT TO DAI EMEPHINI DAM, FROM EMEPHINI DAM BACK TO DALMENY MAIN ROAD TUF BACK TO EMTSHEBHENI TAXI RANK. PICK UP POINT THREE.	
	FROM EMTSHEBHENI TAXI RANK ON M25, STRAIGHT TO P138 TURNING AT AND MOLWENI ROAD AT GWALA'S HOUSE BACK TO P138 JOIN M25 BACK T RANK.	

		<b>transport</b> Department: Transport Province of KwaZulu-Natal		GAZETTE LGKZNG29-2018- OCT REGION: ALL
1)	Application N	Number: APP0104797	2)	Gazette Number: LGKZNG29-2018-OCT
3)	ID NO. 2018/	OMFOSA ENTERPRISE(PTY)LTD 113680/07 NOT AVAILABLE	4)	Applicant Address: P.O BOX 11620 NEWCASTLE 2940
5)	Existing Lice ID NO. NOT A	nce Holder: NOT APPLICABLE APPLICABLE	6)	Existing Licence Holder Address: NOT APPLICABLE
7)	Type of appli	ication: NEW OPERATING LICENCE	8)	<b>Operating Licence Number:</b> NOTAVAILABLE
9)	Vehicle Type	: OTHER	10)	1 X 6 (SEATED) + 0 (STANDING)
11)	Region: UTH	UKELA		
12.1	FROM 99			RE-ARRANGED PICK UP POINTS WITHIN THE OVINCE OF KWAZULU-NATAL AND RETURN.

		<b>transport</b> Department: Transport <b>Province of KwaZulu-Natal</b>			GAZETTE LGKZNG29-2018- OCT REGION: ALL
1)	Application N	Number: APP0104811	2)		Gazette Number: LGKZNG29-2018-OCT
3)	Applicant: Z. ID NO. 68011 Association:		<b>4)</b>		Applicant Address: P.O BOX 5897 VRYHEID 3100
5)	Existing Lice ID NO. NOT A	nce Holder: NOT APPLICABLI APPLICABLE	E 6)		Existing Licence Holder Address: NOT APPLICABLE
7)	Type of appli	ication: NEW OPERATING LIC	ENCE 8)		<b>Operating Licence Number:</b> LGKZN0803000153
9)	Vehicle Type	: MINIBUS	10	)	1 X 15 (SEATED) + 0 (STANDING)
11)	Region: ZUL	ULAND			
12.1	VRYHEID	INTO STRETCH CRESCENT F NTINUE AND PASS MNYATHI	ROAD, TURN LEF	T II	ANK FROM VRYHEID PLAZA TAXI RANK IN NTO R69, CONTINUE AND TURN RIGHT INTO CONTINUE TO MSAHWENI STORE TAXI RANK
12.2	RIGHT IN				AZA TAXI RANK INTO CHURCH STREET, TURN THE SAME ROAD AND TURN LEFT INTO
12.3	RIGHT IN STREET,O SAME RO	TO STRETCH CRESCENT , CO CONTINUE WITH SAME ROAD	ONTINUE WITH TI AND TURN LEFT OUTH STREET, CO	HE ' IN DN1	BHEKUZULU TAXI RANK INTO R69, TURN SAME ROAD AND JOIN CHURCH ITO WEST STREET, CONTINUE WITH THE TINUE WITH THE SAME ROAD AND TURN BHEKUZULU TAXI RANK.
12.4	CONTINU		IN R34, CONTINU		D PLAZA TAXI RANK INTO CHURCH STREET, WITH THE SAME ROAD, TO DANNY DALTON
12.5		R SERVICE: FROM VRYHEID T ND RETURN.	AXI RANK TO PO	IN	TS WITHIN THE PROVINCE OF KWAZULU-
12.6	R69 CON		THEN TURN RIG		NK INTO CRESCENT ROAD TURN LEFT INTO T INTO R618 THEN TURN RIGHT INTO
12.7	AND TUR AGAIN IN PASSING TURN LEF	N RIGHT INTO N11 INTO LAIN TO PIENAAR STREET, IN VOL GREYLINGSTAD THEN RIGH	GSNEK STREET, KRUST, THEN CO T TO R51 PASSIN RISSIK STREET, II	LE DNT IG I NT(	RESCENT, TO CHURCH STREET, INTO R34 EFT INTO JOUBERT STREET, THEN RIGHT TINUE WITH R23 PAST STANDERTON, BALFOUR TO JOIN N3 PASSING HEIDELBERG O DE VILLIERS, INTO WANDERERS SING THE SAME ROUTE
12.8	WITH THE	E SAME ROAD, TURN RIGHT I	NTO R618, PASS	NG	CENT ROAD, TURN LEFT INTO R66, CONTINUE GOME POLICE STATION THEN TURN RIGHT ANK AND RETURN USING THE SAME ROUTE
12.9	LEFT INT		R66, THEN TURN	RI	34 CONTINUE WITH THE SAME ROAD TURN GHT INTO MAHLABATHINI THEN PROCEED TO DUTE
12.1	STREET I CONTINU	NTO R34 AND CONTINUE WIT	TH THE SAME RO	AD	ETCH CRESCENT, TURN LEFT INTO EAST ), PASS MELMOTH TURN LEFT TO NKWALINI, ANGENI TAXI RANK AND RETURN.
12.1	PASS ME PASS BAL RIGHT IN OLD FOR AND RET	LMOTH JOINING R66, PASS E LLITO THEN CONTINUE ALON TO LEOPARD STREET THEN T ROAD THEN TURN LEFT IN	SHOWE, PASS G IG THE COAST TH JOIN BEREA ROA TO UMGENI ROAI	INC HEN D,	ET INTO R34 AND CONTINUE ALONG R34, GINDLOVU TILL JOIN N2 PROCEED ALONG N2, N TURN LEFT INTO UMGENI ROAD AND TURN CONTINUE INTO NEW MARKET TURN INTO AGAIN INTO NEW DURBAN STATION TAXI RANK

	<b>transport</b> Department:         Transport         Province of KwaZulu-Natal	GAZETTE LGKZNG29-2018- OCT REGION: ALL
12.12	FROM VRYHEID PLAZA TO PONGOLA.	REGION. ALL
	FROM VRYHEID PLAZA TAXI RANK INTO STRETCH CRESCENT, TURN LE R69, PASS LOUWSBURG, CONTINUE ALONG R69 THEN TURN LEFT INTO REACHING PONGOLA TAXI RANK, AND RETURN.	
	RETURN JOURNEY: SAME AS FORWARD.	
12.13	VRYHEID PLAZA TO PAULPIETTERSBURG.	
	FROM VRYHEID PLAZA TAXI RANK INTO STRETCH CRESCENT ROAD, T INTO P34/4, CONTINUE WITH THE SAME ROAD AND TURN RIGHT INTO F RANK.	
	RETURN.	
	FROM VRYHEID PLAZA TAXI RANK, INTO CHURCH STREET, TURN RIGH R33, CONTINUE WITH THE SAME ROAD AND TURN RIGHT INTO PAULPII RETURN. RETURN JOURNEY: SAME AS FORWARD JOURNEY.	
12.14	VRYHEID PLAZA TAXI RANK TO DUNDEE.	
	FROM VRYHEID PLAZA TAXI RANK, TURN RIGHT INTO CHURCH STREE STREET, JOIN R34 BECOMING R33, INTO AND ALONG R33, TURN RIGHT RETURN.	T, CONTINUE ALONG CHURCH INTO DUNDEE TAXI RANK AND
	RETURN JOURNEY: SAME AS FORWARD JOURNEY.	
12.15	VRYHEID PLAZA TO HLOBANE.	
	FROM VRYHEID PLAZA TAXI RANK INTO STRETCH CRESCENT ROAD, T RIGHT INTO P49 AND PROCEED TO HLOBANE TAXI RANK.	URN LEFT INTO R69 AND TURN
12.16	VRYHEID PLAZA TAXI RANK TO NEWCASTLE.	
	FROM VRYHEID TAXI RANK INTO CHURCH STREET,INTO R33 TURN RIG UTRCHT, THEN TURN LEFT INTO R23 THEN TURN RIGHT AND JOINING A NEWCASTLE TAXI RANK AND RETURN.	
	RETURN JOURNEY: SAME AS FORWARD JOURNEY.	

		<b>transport</b> Department: Transport Province of KwaZulu-Natal			GAZETTE LGKZNG29-2018- OCT REGION: ALL
1)	Application N	Number: APP0104812	2)	Gazette Number: LG	KZNG29-2018-OCT
3)	Applicant: KI ID NO. 60121 Association:		4)	Applicant Address: 27 ISIKHWAMA ROAL MOLWENI	D
5)	Existing Lice	nce Holder: NOT APPLICABLE APPLICABLE	6)	3650 Existing Licence Hol NOT APPLICABLE	der Address:
7)	Type of appli	ication: NEW OPERATING LICENCE	8)	Operating Licence N	umber: NOTAVAILABLE
9)	Vehicle Type	: MINIBUS	10)	1 X 14 (SEATED) + 0	(STANDING)
11)	Region: DUR	BAN WEST			
12.1	INTO SMI STREET, TEACHER AND BER PICK UP INTO KEN CIRCLE, F MUSGRA OFF. THE	PROVED TAXI RANK IN PINE STREET (RAN TH STREET, PICK UP AND DROP OFF ALOI PICK UP ALL COMMUTERS INTENDED TO I RS CENTRE, DURBAN RAILWAY STATION, ( EA AREAS. THEN PROCEED INTO ALBERT AND DROP OFF AT DURBAN RAILWAY STA IT ROAD, PICK UP DROP AT GAME CITY PF PROCEED INTO FLORIDA ROAD. PICK UP A VE CENTRE, PROCEED AND TURN LEFT IN N PROCEED AT BEREA CENTRE AND ALO OPPING OFF, TURN LEFT INTO ALIWAL ST	NG SM BE CC GAME STRE TION, ROCEI ND D ITO (M NG BE	ITH STREET, THEN TO NVEYED TO KWAMAS CITY AND ALL THE WA ET PROCEED INTO (R PICK UP AND DROP (C ED INTO FIRST AVENU ROP OFF EN-ROUTE, 113) BEREA ROAD NOI EREA ROAD. PROCEEI	URN RIGHT INTO FIELD SHU TAXI RANK, AY TO MORNINGSIDE (102) UMNGENI ROAD, DFF, THEN TURN LEFT JE, THEN MITCHELL THEN TURN LEFT INTO RTH PICK UP AND DROP D INTO WEST STREET
12.2	STREET, NORTH C UP OF PA RIGHT IN INTO WAR	EATRE LANE, RANK NO. 82 WEST STREET LEFT INTO ALBERT STREET INTO UMGENI OAST ROAD, RIGHT INTO OLD NORTH CO SSENGERS AND RETURN ALONG NORTH TO QUEEN STREET, RIGHT INTO RUSSELL RWICK AVENUE, RIGHT INTO ALICE STREE LEFT INTO BROOK STREET, RIGHT INTO T	ROAI AST R COAS STRE T, RIC	D, NO PICKING UP OF OAD TO RED HILL PO T ROAD, UMGENI ROA EET, LEFT INTO LEOPO GHT INTO MARKET RO	PASSENGERS, INTO ST OFFICE, NO PICKING AD, SOLDIERS WAY, DLD STREET, RIGHT DAD, LEFT INTO WEST
12.3	FROM HIL TURN LEF	ST TO PINETOWN. LLCREST TAXI RANK LEFT INANDA ROAD, FT TO OLD MAIN ROAD AND THEN TURN R XI RANK AND RETURN TO HILLCREST TAX	IGHT	TO ANDERSON ROAD	
12.4	FROM MC INTO M13 BEREA R UNIVERS ALLOCAT RETURN FROM W STREET,	II TO DURBAN AND RETURN DUWENI TAXI RANK TURN RIGHT TO INAND AND LEFT INTO N3 AT PARADISE VALLEY OAD NORTH, INTO OLD DUTCH ROAD, TUP ITY AVENUE, RIGHT TO LANCERS ROAD, F ED TAXI RANK. ILLS ROAD TAXI RANK, RIGHT INTO WARV LEFT INTO RUSSEL STREET AND PROCEE TO MOLWENI TAXI RANK ALONG THE SAM	AND RN RIC RIGHT VICK /	PROCEED INTO DURB BHT INTO MARKET RO INTO WILLS ROAD PR AVENUE / MARKET RO ECTLY TO THE WEST	AN, TURN LEFT INTO AD, RIGHT INTO ROCEED INTO THE AD, LEFT INTO WEST ERN FREEWAY (N3) AND
12.5	FROM MC	II TO HILLCREST. DLWENI TAXI RANK TURN RIGHT TO INANE D TO A TAXI STOP NEAR BUS TOYOTA AN ST TAXI RANK AND RETURN TO MOLWENI	D THE	N TURN BACK AT ASH	

	<b>transport</b> Department:         Transport         Province of KwaZulu-Natal	GAZETTE LGKZNG29-2018- OCT REGION: ALL
12.6	MOLWENI TO KLOOF	REGION. ALL
	FROM MOLWENI TAXI RANK TURN RIGHT TO INANDA ROAD AND TU RIGHT INTO BRIDLE ROAD AND PROCEED PAST KRANSKLOOF NAT KLOOF FALLS ROAD INTO CHURCH ROAD TURN RIGHT INTO OLD M CENTRE AND RETURN.	TURE RESERVE PROCEED ON
12.7	MOLWENI TO WATERFALL.	
	FROM MOLWENI TAXI RANK, TURN RIGHT TO INANDA ROAD AND T TURN RIGHT TO ROCK ROAD AND THEN TURN RIGHT INTO INANDA WATERFALL TAXI RANK AND THEN BACK TO MOLWENI TAXI RANK	A ROAD AND DRIVE INTO
12.8	WYEBANK TO DURBAN AND RETURN.	
	FROM MOLWENI TAXI RANK PROCEED BY WYBANK ROAD, TURN LE SANDER ROAD, TURN LEFT INTO CONVENTRY AVENUE, TURN RIGH LEFT INTO OLD MAIN ROAD, TURN RIGHT INTO STAPLETON ROAD, L DURBAN, LEFT INTO BEREA ROAD NORTH, PROCEED TO JOIN OLD ROAD, RIGHT INTO UNIVERSITY AVENUE, RIGHT INTO LANCERS LAN RANK AT WILLS ROAD TAXI RANK. RETURN ALONG WARWICK AVENUE/MARKET ROAD, LEFT INTO WE STREET AND PROCEED DIRECTLY INTO WESTERN FREEWAY (N3)/ RANKALONG THE SAME ROUTE IN THE OPPOSITE DIRECTION.	IT INTO SHEPSTONE ROAD, TURN LEFT INTO M13 JOIN N3 TOWARDS DUTCH ROAD, RIGHT INTO MARKET NE, RIGHT INTO WILLS ROAD AND
12.9	WYEBANK TO NEW GERMANY - PINETOWN AND RETURN	
	FROM WYEBANK TAXI RANK TURN LEFT TO HILLTOP ROAD, AND T TURN RIGHT INTO HILLTOP ROAD, TURN RIGHT INTO WYEBANK RO ROAD, THEN CROSS INTO SANDER ROAD AND TURN LEFT INTO CO SHEPSTONE ROAD, RIGHT INTO BLASE ROAD AND TURN RIGHT IN INTO ESCOM ROAD, LEFT VALLEY VIEW ROAD, RIGHT INTO LENNE RIGHT INTO OTTO VOLEK ROAD, THEN PROCEED ON STAPLETON RIGHT INTO ESCOM ROAD, LEFT INTO SUFFERT STREET, RIGHT IN OPPENHEIMER STREET, LEFT INTO DEVON ROAD RIGHT INTO OFF BEVISS ROAD, LEFT INTO CHERRY ROAD, LEFT INTO CHERRY F STREET, RIGHT INTO HALIFAX ROAD TO REJOIN CROMPTON STRE RIGHT INTO SCOTT ROAD, LEFT INTO MANORS ROAD, LEFT INTO C ON MOODIE STREET, RIGHT INTO HILL STREET THEN JOIN ANDERS ANDERSON ROAD TAXI RANK AND RETURN TO WYBANK ALONG TH	DAD, AND TURN LEFT INTO GLAMIS ONVENTRY AVENUE AND LEFT INTO TO CHELSEA AVENUE AND LEFT R ROAD, LEFT INTO FALCON ROAD, ROAD, RIGHT INTO OLD MAIN ROAD, ITO MASON STREET, RIGHT INTO PENHEIMER STREET, RIGHT INTO OAD AND TURN AROUND ON ROAD, LEFT INTO CROMPTON EET ALONG CROMPTON STREET, GLENUGIE ROAD, THEN PROCEED SON ROAD AND RANK AT
12.10	9 WYEBANK AND WESTMEAD AND RETURN	
	FROM WYEBANK TAXI RANK TURN RIGHT INTO FANNIN ROAD, PRO TURN BACK BY THE SAME ROAD AND TURN RIGHT INTO WYEBANK ROAD, TURN LEFT INTO M13 AND RIGHT INTO RICHMOND ROAD, T HILLCLIMB ROAD INTO GOODWOOD ROAD, PROCEED TO P.M.C. GI ROUTE AND TURN RIGHT INTO HILLCLIMB ROAD, TURN LEFT INTO KYLAMI ROAD, TURN LEFT INTO CIRCUIT ROAD AND TURN LEFT IN INTO ALBERT ROAD, TURN LEFT INTO CIRCUIT ROAD AND TURN LEFT IN CROSS INTO OLD MAIN ROAD AND TURN RIGHT INTO ANDERSON F RANK AND RETURN TO WYEBANK ALONG THE SAME ROUTE.	K ROAD, PROCEED TO PIONEER URN RIGHT TO TRAFFORD ROAD, ROUP AND RETURN BY THE SAME SUKUZA ROAD, TURN RIGHT INTO ITO MALCOLM ROAD, TURN RIGHT N LEFT INTO RICHMOND ROAD,

			~
AND A		Pepartment:	GAZETTE
R		ransport	LGKZNG29-2018- OCT
and a second		rovince of KwaZulu-Natal	REGION: ALL
12.11	WYEBANK 1	TO PINETOWN AND RETURN	
	AVENUE AN ALOE AVEN WYEBANK F INTO UMUN WYBANK RC CRESCENT BOHMER RC GLENUGIE F	YEBANK TAXI RANK TURN LEFT TO CIRCLE DRIVE, PROCEED A ID TURN LEFT INTO DAISY LANE AND TURN RIGHT INTO ALMONI UE AND LEFT INTO CHERRY ROAD, AND TURN RIGHT INTO CIRC ROAD AND TURN RIGHT INTO THUTHUKA DRIVE AND LEFT INTO GA ROAD, LEFT UMUNGA ROAD RIGHT MDONI CRESCENT, LEFT DAD THEN TURN LEFT INTO GLAMIS ROAD AND TURN RIGHT INT AND RIGHT INTO GLAMIS ROAD THEN TURN RIGHT INTO BOSSE DAD CROSS INTO HIGH STREET, TURN RIGHT INTO CAMPBELL R ROAD AND TURN RIGHT INTO KINGS ROAD AND LEFT INTO AND ROAD TAXI RANK AND RETURN BY THE SAME ROUTE TO WYBA	D AVENUE AND RIGHT INTO CLE DRIVE AND RIGHT INTO WYEBANK ROAD, RIGHT UMUNGA ROAD, RIGHT TO GORDON PIRRIE E STREET AND RIGHT INTO ROAD WHICH BECOMES ERSON ROAD INTO
	CRESCENT THUTHUKA BOSSE STR MANORS RO CRESCENT AND LEFT IN ROAD AND	YBANK TAXI RANK TURN LEFT INTO UMUNGA ROAD, THEN TURI AND TURN LEFT INTO UMUNGA ROAD AND LEFT INTO WYBANK DRIVE AND LEFT INTO WYBANK ROAD, THEN LEFT INTO GLAMIS EET, RIGHT INTO BOHMER ROAD THEN CROSS INTO HIGH SREE OAD AND RIGHT INTO DOONE ROAD, LEFT INTO BEARE DRIVE, CI AND RIGHT INTO FERNLEIGH ROAD LEFT INTO TYRONE SPY, RI NTO MANORS ROAD, TURN RIGHT INTO GLENUGIE ROAD AND TU LEFT INTO ANDERSON ROAD INTO ANDERSON ROAD TAXI RANK IE TO WYBANK TAXI RANK.	ROAD AND RIGHT INTO ROAD, TURN RIGHT INTO T AND RIGHT INTO ROSS TO JOIN FAIRVIEW GHT INTO PADFIELD ROAD JRN RIGHT INTO KINGS
	TURN RIGH TURN RIGH INTO KLOOI RIGHT INTO ROAD AND ROAD,PROO MAIN ROAD ROAD AND	YBANK TAXI RANK TURN RIGHT INTO DAHLIA DRIVE, RIGHT INTO T INTO ROCK AND TURN RIGHT INTO WYBANK ROAD, RIGHT INT T INTO KRANTZVIEW ROAD AND TURN LEFT INTO EDWIN SWALE FLANDS ROAD AND LEFT INTO BUCKINGHAM ROAD AND LEFT IN D DAN PIENAAR ROAD, LEFT INTO DOUGLAS ROAD AND TURN LE RIGHT INTO IMPANGELE ROAD, TURN LEFT INTO ABELIA ROAD A CEED TO WILLINGDON AVENUE TURN RIGHT INTO PIONEER RO AND TURN LEFT INTO VILLAGE ROAD LEFT INTO M13 AND TURI RIGHT INTO ANDERSON ROAD INTO ANDERSON TAXI RANK AND WYBANK TAXI RANK.	O MARIEVALE DRIVE AND ES ROAD AND PROCEED NTO EMOLWENI ROAD AND FT INTO KLOOF FALLS AND RIGHT INTO CHURCH AD,PROCEED INTO OLD N LEFT INTO OLD MAIN
12.12	3. MOLWEN	I TO WESTMEAD.	
	TO M13 TUF	WENI TAXI RANK TURN RIGHT TO INANDA RD. TURN LEFT OLD M RN RIGHT TO RICHMOND ROAD LEFT TO TRAFFORD ROAD LEFT ANDER ROAD AND RETURN BY THE SAME ROUTE.	
12.13	1. MOLWEN	I TO PINETOWN.	
	HILLCREST	WENI TAXI RANK TURN RIGHT TO INANDA ROAD AND PROCEED THEN TURN LEFT TO OLD MAIN ROAD AND LEFT TO M13 PROCE ROAD AND TURN RIGHT TO ANDERSON RD. INTO ANDERSON RD NI.	EED AND TURN LEFT INTO
12.14	2. MOLWEN	I TO NEW GERMANY.	
	TURN LEFT RD. AND TH	WENI TAXI RANK TURN RIGHT TO INANDA ROAD PROCEED TURI TO M13 AND TURN LEFT TO OLD MAIN ROAD IN PINETOWN AND IEN TURN RIGHT TO LAUTH ROAD AND TURN LEFT TO CROMPTO ONE RD. TO NEW GERMANY AND TURN AROUND AND RETURN	TURN LEFT TO GLENUGIE

		3	transport		GAZET	TE
2			Department:		LGKZNG29-201	
Ę	CALIFORNIA CONTRACTOR		Transport Province of KwaZulu-Natal		OCT REGION: ALL	
1)	Applica	ation I	Number: APP0104813	2)	Gazette Number: LGKZNG29-2018-0	СТ
3)	Applica ID NO.	<b>ant:</b> B 61030		4)	Applicant Address: P.O. BOX16 HAMMERSDALE 3670	
5)			ence Holder: NOT APPLICABLE APPLICABLE	6)	Existing Licence Holder Address: NOT APPLICABLE	
7)	Туре о	f appl	ication: NEW OPERATING LICENCE	8)	Operating Licence Number: NOTAVA	AILABLE
9)	Vehicle	э Туре	: MINIBUS	10)	1 X 15 (SEATED) + 0 (STANDING)	
11)			RBAN WEST			
12.1	INT STF TEA ANE PIC INT CIR OFF ONI	O SMI REET, ACHEF D BER K UP / O KEN CLE, I SGRA F. THE LY DR	PROVED TAXI RANK IN PINE STREET (RAN TH STREET, PICK UP AND DROP OFF ALON PICK UP ALL COMMUTERS INTENDED TO B RS CENTRE, DURBAN RAILWAY STATION, C EA AREAS. THEN PROCEED INTO ALBERT AND DROP OFF AT DURBAN RAILWAY STA IT ROAD, PICK UP DROP AT GAME CITY PF PROCEED INTO FLORIDA ROAD. PICK UP A VE CENTRE, PROCEED AND TURN LEFT IN IN PROCEED AT BEREA CENTRE AND ALOI OPPING OFF, TURN LEFT INTO ALIWAL ST	NG SM BE CC SAME STRE TION, ROCEE ND D ITO (M NG BE REET	AITH STREET, THEN TURN RIGHT INTO DIVEYED TO KWAMASHU TAXI RANK, CITY AND ALL THE WAY TO MORNING ET PROCEED INTO (R102) UMNGENI PICK UP AND DROP OFF, THEN TURN ED INTO FIRST AVENUE, THEN MITCH ROP OFF EN-ROUTE, THEN TURN LEF M13) BEREA ROAD NORTH PICK UP AN EREA ROAD. PROCEED INTO WEST S THEN LEFT INTO PINE STREET TAXI	O FIELD GSIDE ROAD, N LEFT IELL FT INTO ND DROP TREET RANK 115.
12.2	STF NOF UP RIG	REET, RTH C OF PA HT IN O WAI	EATRE LANE, RANK NO. 82 WEST STREET LEFT INTO ALBERT STREET INTO UMGENI OAST ROAD, RIGHT INTO OLD NORTH CO/ SSENGERS AND RETURN ALONG NORTH TO QUEEN STREET, RIGHT INTO RUSSELL RWICK AVENUE, RIGHT INTO ALICE STREE LEFT INTO BROOK STREET, RIGHT INTO T	ROAI AST R COAS . STRE T, RIC	D, NO PICKING UP OF PASSENGERS, OAD TO RED HILL POST OFFICE, NO T ROAD, UMGENI ROAD, SOLDIERS V EET, LEFT INTO LEOPOLD STREET, RI GHT INTO MARKET ROAD, LEFT INTO	INTO PICKING WAY, IGHT WEST
12.3	FRC TUF	OM HIL RN LEI	ST TO PINETOWN. LLCREST TAXI RANK LEFT INANDA ROAD, I FT TO OLD MAIN ROAD AND THEN TURN R XI RANK AND RETURN TO HILLCREST TAX	IGHT <sup>·</sup>	TO ANDERSON ROAD AND INTO AND	
12.4	MC	LWEN	NI TO DURBAN AND RETURN			
	INT BEF UNI ALL	O M13 REA R VERS OCAT	DLWENI TAXI RANK TURN RIGHT TO INAND AND LEFT INTO N3 AT PARADISE VALLEY OAD NORTH, INTO OLD DUTCH ROAD, TUR ITY AVENUE, RIGHT TO LANCERS ROAD, R ED TAXI RANK.	AND RN RIC	PROCEED INTO DURBAN, TURN LEFT GHT INTO MARKET ROAD, RIGHT INTO	T INTO D
	RE	TURN				
	STF	REET,	ILLS ROAD TAXI RANK, RIGHT INTO WARV LEFT INTO RUSSEL STREET AND PROCEE TO MOLWENI TAXI RANK ALONG THE SAM	D DIR	RECTLY TO THE WESTERN FREEWAY	
12.5	MC	LWEN	NI TO HILLCREST.			
	PRO	DCEE	DLWENI TAXI RANK TURN RIGHT TO INAND D TO A TAXI STOP NEAR BUS TOYOTA ANI ST TAXI RANK AND RETURN TO MOLWENI	D THE	EN TURN BACK AT ASHLEY DRIVE TO	

		transport		GAZETTE
2		Department:		LGKZNG29-2018-
		Transport Province of KwaZulu-Natal		OCT
	AUTE SAL			REGION: ALL
12.6	MOLWEN	II TO KLOOF		
	RIGHT IN KLOOF F	DLWENI TAXI RANK TURN RIGHT TO I FO BRIDLE ROAD AND PROCEED PAS ALLS ROAD INTO CHURCH ROAD TUF AND RETURN.	ST KRANSKLOOF NATURE RESE	ERVE PROCEED ON
12.7	MOLWEN	I TO WATERFALL.		
	TURN RIG	DEWENI TAXI RANK, TURN RIGHT TO SHT TO ROCK ROAD AND THEN TURN ALL TAXI RANK AND THEN BACK TO M	RIGHT INTO INANDA ROAD AN	D DRIVE INTO
12.8	WYEBANI	K TO DURBAN AND RETURN.		
	SANDER LEFT INT DURBAN, ROAD,RIC RANK AT RETURN	DEWENI TAXI RANK PROCEED BY WY ROAD, TURN LEFT INTO CONVENTRY O OLD MAIN ROAD, TURN RIGHT INTO LEFT INTO BEREA ROAD NORTH, PRO GHT INTO UNIVERSITY AVENUE, RIGH WILLS ROAD TAXI RANK. ALONG WARWICK AVENUE/MARKET	AVENUE, TURN RIGHT INTO SH STAPLETON ROAD, LEFT INTO DEED TO JOIN OLD DUTCH RO T INTO LANCERS LANE, RIGHT I ROAD, LEFT INTO WEST STREE	EPSTONE ROAD, TURN M13 JOIN N3 TOWARDS DAD, RIGHT INTO MARKET NTO WILLS ROAD AND T, LEFT INTO RUSSEL
		ND PROCEED DIRECTLY INTO WEST		RN TO MOLWENI TAXI
12.9	WYEBAN	K TO NEW GERMANY - PINETOWN AI	ID RETURN	
	TURN RIG ROAD, TH SHEPSTC INTO ESC RIGHT IN OPPENHE BEVISS R HENWOO STREET, RIGHT IN ON MOOE ANDERSC	EBANK TAXI RANK TURN LEFT TO H GHT INTO HILLTOP ROAD, TURN RIGH EN CROSS INTO SANDER ROAD AND INE ROAD, RIGHT INTO BLASE ROAD OM ROAD, LEFT VALLEY VIEW ROAD TO OTTO VOLEK ROAD, THEN PROCH TO ESCOM ROAD, LEFT INTO SUFFEI EIMER STREET, LEFT INTO DEVON RE OAD, LEFT INTO CHERRY ROAD, LEF D ROAD TO REJOIN CHERRY ROAD, LEF D ROAD TO REJOIN CHERRY ROAD, RIGHT INTO HALIFAX ROAD TO REJO TO SCOTT ROAD, LEFT INTO MANOR DIE STREET, RIGHT INTO HILL STREE DN ROAD TAXI RANK AND RETURN TO	T INTO WYEBANK ROAD, AND T TURN LEFT INTO CONVENTRY AND TURN RIGHT INTO CHELS , RIGHT INTO LENNER ROAD, L ED ON STAPLETON ROAD, RIG RT STREET, RIGHT INTO MASON DAD RIGHT INTO OPPENHEIMET T INTO HENWOOD ROAD AND T LEFT INTO CHERRY ROAD, LEF IN CROMPTON STREET ALONG S ROAD, LEFT INTO GLENUGIE T THEN JOIN ANDERSON ROAD	FURN LEFT INTO GLAMIS AVENUE AND LEFT INTO EA AVENUE AND LEFT EFT INTO FALCON ROAD, INTINTO OLD MAIN ROAD, INTREET, RIGHT INTO R STREET, RIGHT INTO FURN AROUND ON T INTO CROMPTON CROMPTON STREET, ROAD, THEN PROCEED AND RANK AT
12.10	9 WYEBA	NK AND WESTMEAD AND RETURN		
	TURN BA ROAD, TU HILLCLIM ROUTE A KYLAMI R INTO ALB CROSS IN	EBANK TAXI RANK TURN RIGHT INT CK BY THE SAME ROAD AND TURN R RN LEFT INTO M13 AND RIGHT INTO B ROAD INTO GOODWOOD ROAD, PF ND TURN RIGHT INTO HILLCLIMB RO OAD, TURN LEFT INTO CIRCUIT ROA ERT ROAD, TURN LEFT INTO WESTM ITO OLD MAIN ROAD AND TURN RIGH D RETURN TO WYEBANK ALONG THE	IGHT INTO WYEBANK ROAD, PF RICHMOND ROAD, TURN RIGH OCEED TO P.M.C. GROUP AND AD, TURN LEFT INTO SUKUZA R D AND TURN LEFT INTO MALCC EAD ROAD AND TURN LEFT INT IT INTO ANDERSON ROAD INTO	ROCEED TO PIONEER T TO TRAFFORD ROAD, RETURN BY THE SAME COAD, TURN RIGHT INTO DLM ROAD, TURN RIGHT TO RICHMOND ROAD,

		transport		GAZETTE
		Transport		OCT
ASISTIC	SALHE SALHE	Province of KwaZulu-Natal		REGION: ALL
12.11	WYEBAN	K TO PINETOWN AND RETU	RN	
	AVENUE ALOE AV WYEBAN INTO UM WYBANK CRESCEI BOHMER GLENUG	AND TURN LEFT INTO DAIS ENUE AND LEFT INTO CHEF K ROAD AND TURN RIGHT II UNGA ROAD,LEFT UMUNGA ROAD THEN TURN LEFT IN NT AND RIGHT INTO GLAMIS ROAD CROSS INTO HIGH S IE ROAD AND TURN RIGHT I	N LEFT TO CIRCLE DRIVE, PROCEED AN Y LANE AND TURN RIGHT INTO ALMONE RY ROAD, AND TURN RIGHT INTO CIRC NTO THUTHUKA DRIVE AND LEFT INTO ROAD RIGHT MDONI CRESCENT, LEFT TO GLAMIS ROAD AND TURN RIGHT INT & ROAD THEN TURN RIGHT INTO BOSSE TREET, TURN RIGHT INTO CAMPBELL RE NTO KINGS ROAD AND LEFT INTO ANDE ETURN BY THE SAME ROUTE TO WYBA	O AVENUE AND RIGHT INTO LE DRIVE AND RIGHT INTO WYEBANK ROAD, RIGHT UMUNGA ROAD, RIGHT O GORDON PIRRIE STREET AND RIGHT INTO OAD WHICH BECOMES ERSON ROAD INTO
	CRESCEI THUTHUH BOSSE S MANORS CRESCEI AND LEF ROAD AN	NT AND TURN LEFT INTO UN KA DRIVE AND LEFT INTO W TREET,RIGHT INTO BOHME ROAD AND RIGHT INTO DO NT AND RIGHT INTO FERNLI T INTO MANORS ROAD,TUR	LEFT INTO UMUNGA ROAD, THEN TURN MUNGA ROAD AND LEFT INTO WYBANK YBANK ROAD, THEN LEFT INTO GLAMIS R ROAD THEN CROSS INTO HIGH SREE ONE ROAD, LEFT INTO BEARE DRIVE, CF EIGH ROAD LEFT INTO TYRONE SPY, RIC N RIGHT INTO GLENUGIE ROAD AND TU OAD INTO ANDERSON ROAD TAXI RANK K.	ROAD AND RIGHT INTO ROAD, TURN RIGHT INTO T AND RIGHT INTO ROSS TO JOIN FAIRVIEW GHT INTO PADFIELD ROAD IRN RIGHT INTO KINGS
	TURN RIG TURN RIG INTO KLC RIGHT IN ROAD AN ROAD, PR MAIN RO. ROAD AN	GHT INTO ROCK AND TURN GHT INTO KRANTZVIEW RO/ OOFLANDS ROAD AND LEFT TO DAN PIENAAR ROAD,LEI ID RIGHT INTO IMPANGELE ROCEED TO WILLINGDON AN AD,AND TURN LEFT INTO VI	RIGHT INTO DAHLIA DRIVE,RIGHT INTO RIGHT INTO WYBANK ROAD,RIGHT INTO AD AND TURN LEFT INTO EDWIN SWALE INTO BUCKINGHAM ROAD AND LEFT IN TT INTO DOUGLAS ROAD AND TURN LEF ROAD,TURN LEFT INTO ABELIA ROAD A (ENUE TURN RIGHT INTO PIONEER ROA LLAGE ROAD LEFT INTO M13 AND TURN ROAD INTO ANDERSON TAXI RANK AND	D MARIEVALE DRIVE AND S ROAD AND PROCEED TO EMOLWENI ROAD AND T INTO KLOOF FALLS ND RIGHT INTO CHURCH D,PROCEED INTO OLD I LEFT INTO OLD MAIN
12.12	3. MOLW	ENI TO WESTMEAD.		
	TO M13 T LEFT ALE	URN RIGHT TO RICHMOND EXANDER ROAD AND RETUR	IGHT TO INANDA RD. TURN LEFT OLD M ROAD LEFT TO TRAFFORD ROAD LEFT RN BY THE SAME ROUTE.	
12.13	1. MOLW	ENI TO PINETOWN.		
	HILLCRE OLD MAIN TO MOLV	ST THEN TURN LEFT TO OL N ROAD AND TURN RIGHT T VENI.	IGHT TO INANDA ROAD AND PROCEED I D MAIN ROAD AND LEFT TO M13 PROCE O ANDERSON RD. INTO ANDERSON RD.	ED AND TURN LEFT INTO
12.14	2. MOLW	ENI TO NEW GERMANY.		
	TURN LE RD. AND	FT TO M13 AND TURN LEFT THEN TURN RIGHT TO LAU	IGHT TO INANDA ROAD PROCEED TURN TO OLD MAIN ROAD IN PINETOWN AND I'H ROAD AND TURN LEFT TO CROMPTC ANY AND TURN AROUND AND RETURN B	TURN LEFT TO GLENUGIE IN STREET AND THEN LEFT

		<b>transport</b> Department: Transport Province of KwaZulu-Natal		GAZETTE LGKZNG29-2018- OCT REGION: ALL
1)	Application N	Number: APP0104814	2)	Gazette Number: LGKZNG29-2018-OCT
3)	Applicant: DI ID NO. 51022 Association:		4)	Applicant Address: P O BOX 138 LINK HILLS KWA-ZULU NATAL 3652
5)	Existing Lice ID NO. NOT A	ence Holder: NOT APPLICABLE APPLICABLE	6)	Existing Licence Holder Address: NOT APPLICABLE
7)	Type of appli	ication: NEW OPERATING LICENCE	8)	Operating Licence Number: NOTAVAILABLE
9)	Vehicle Type	: MINIBUS	10)	1 X 15 (SEATED) + 0 (STANDING)
,	Region: DUR	BAN WEST		
12.1	INTO SMI STREET, TEACHEF AND BER PICK UP A INTO KEN CIRCLE, F MUSGRA OFF. THE	TH STREET, PICK UP AND DROP OFF ÀLOI PICK UP ALL COMMUTERS INTENDED TO I RS CENTRE, DURBAN RAILWAY STATION, ( EA AREAS. THEN PROCEED INTO ALBERT AND DROP OFF AT DURBAN RAILWAY STA IT ROAD, PICK UP DROP AT GAME CITY PF PROCEED INTO FLORIDA ROAD. PICK UP A VE CENTRE, PROCEED AND TURN LEFT IN N PROCEED AT BEREA CENTRE AND ALO	NG SM BE CC GAME STRE TION, ROCEE ND D ITO (M NG BE	CITY AND ALL THE WAY TO MORNINGSIDE EET PROCEED INTO (R102) UMNGENI ROAD, , PICK UP AND DROP OFF, THEN TURN LEFT
12.2	STREET, NORTH C UP OF PA RIGHT IN INTO WAR	LEFT INTO ALBERT STREET INTO UMGENI OAST ROAD, RIGHT INTO OLD NORTH CO/ SSENGERS AND RETURN ALONG NORTH TO QUEEN STREET, RIGHT INTO RUSSELL	ROAI AST R COAS STRE T, RIC	T INTO RUSSELL STREET, RIGHT INTO ALICE D, NO PICKING UP OF PASSENGERS, INTO ROAD TO RED HILL POST OFFICE, NO PICKING ST ROAD, UMGENI ROAD, SOLDIERS WAY, EET, LEFT INTO LEOPOLD STREET, RIGHT GHT INTO MARKET ROAD, LEFT INTO WEST TRE LANE AND PROCEED TO RANK 82.
12.3	FROM HIL TURN LEF		IGHT	OLD MAIN ROAD, TURN LEFT TO M13 AND TO ANDERSON ROAD AND INTO ANDERSON IK.
12.4	FROM MC INTO M13 BEREA R UNIVERS ALLOCAT RETURN FROM W STREET,	AND LEFT INTO N3 AT PARADISE VALLEY OAD NORTH, INTO OLD DUTCH ROAD, TUF ITY AVENUE, RIGHT TO LANCERS ROAD, F ED TAXI RANK. ILLS ROAD TAXI RANK, RIGHT INTO WARV	AND RN RIC RIGHT VICK A	NTO WILLS ROAD PROCEED INTO THE AVENUE / MARKET ROAD, LEFT INTO WEST RECTLY TO THE WESTERN FREEWAY (N3) AND
12.5	MOLWEN FROM MC PROCEEL	II TO HILLCREST.	DA RO	AD AND TURN LEFT OLD MAIN ROAD (R103) EN TURN BACK AT ASHLEY DRIVE TO

	transport         Department:         Transport         Province of KwaZulu-Natal	GAZETTE LGKZNG29-2018- OCT REGION: ALL
12.6	MOLWENI TO KLOOF	
	FROM MOLWENI TAXI RANK TURN RIGHT TO INANDA ROAD AND TUR RIGHT INTO BRIDLE ROAD AND PROCEED PAST KRANSKLOOF NATU KLOOF FALLS ROAD INTO CHURCH ROAD TURN RIGHT INTO OLD M/ CENTRE AND RETURN.	JRE RESERVE PROCEED ON
12.7	MOLWENI TO WATERFALL.	
	FROM MOLWENI TAXI RANK, TURN RIGHT TO INANDA ROAD AND TU TURN RIGHT TO ROCK ROAD AND THEN TURN RIGHT INTO INANDA I WATERFALL TAXI RANK AND THEN BACK TO MOLWENI TAXI RANK A	ROAD AND DRIVE INTO
12.8	WYEBANK TO DURBAN AND RETURN.	
	FROM MOLWENI TAXI RANK PROCEED BY WYBANK ROAD, TURN LEF SANDER ROAD, TURN LEFT INTO CONVENTRY AVENUE, TURN RIGHT LEFT INTO OLD MAIN ROAD, TURN RIGHT INTO STAPLETON ROAD, LE DURBAN, LEFT INTO BEREA ROAD NORTH, PROCEED TO JOIN OLD D ROAD, RIGHT INTO UNIVERSITY AVENUE, RIGHT INTO LANCERS LANE RANK AT WILLS ROAD TAXI RANK. RETURN ALONG WARWICK AVENUE/MARKET ROAD, LEFT INTO WES STREET AND PROCEED DIRECTLY INTO WESTERN FREEWAY (N3)AN RANKALONG THE SAME ROUTE IN THE OPPOSITE DIRECTION.	INTO SHEPSTONE ROAD, TURN EFT INTO M13 JOIN N3 TOWARDS DUTCH ROAD, RIGHT INTO MARKET E, RIGHT INTO WILLS ROAD AND T STREET, LEFT INTO RUSSEL
12.9	WYEBANK TO NEW GERMANY - PINETOWN AND RETURN	
	FROM WYEBANK TAXI RANK TURN LEFT TO HILLTOP ROAD, AND TU TURN RIGHT INTO HILLTOP ROAD, TURN RIGHT INTO WYEBANK RO/ ROAD, THEN CROSS INTO SANDER ROAD AND TURN LEFT INTO CON SHEPSTONE ROAD, RIGHT INTO BLASE ROAD AND TURN RIGHT INTO INTO ESCOM ROAD, LEFT VALLEY VIEW ROAD, RIGHT INTO LENNER RIGHT INTO OTTO VOLEK ROAD, THEN PROCEED ON STAPLETON R RIGHT INTO ESCOM ROAD, LEFT INTO SUFFERT STREET, RIGHT INTO OPPENHEIMER STREET, LEFT INTO DEVON ROAD RIGHT INTO OPPE BEVISS ROAD, LEFT INTO CHERRY ROAD, LEFT INTO HENWOOD RO HENWOOD ROAD TO REJOIN CHERRY ROAD, LEFT INTO CHERRY RO STREET, RIGHT INTO HALIFAX ROAD TO REJOIN CROMPTON STREE RIGHT INTO SCOTT ROAD, LEFT INTO MANORS ROAD, LEFT INTO GL ON MOODIE STREET, RIGHT INTO HILL STREET THEN JOIN ANDERSO ANDERSON ROAD TAXI RANK AND RETURN TO WYBANK ALONG THE	AD, AND TURN LEFT INTO GLAMIS NVENTRY AVENUE AND LEFT INTO O CHELSEA AVENUE AND LEFT R ROAD, LEFT INTO FALCON ROAD, OAD, RIGHT INTO OLD MAIN ROAD, O MASON STREET, RIGHT INTO ENHEIMER STREET, RIGHT INTO OAD AND TURN AROUND ON OAD, LEFT INTO CROMPTON ET ALONG CROMPTON STREET, LENUGIE ROAD, THEN PROCEED ON ROAD AND RANK AT
12.10	9 WYEBANK AND WESTMEAD AND RETURN	
	FROM WYEBANK TAXI RANK TURN RIGHT INTO FANNIN ROAD, PROC TURN BACK BY THE SAME ROAD AND TURN RIGHT INTO WYEBANK I ROAD, TURN LEFT INTO M13 AND RIGHT INTO RICHMOND ROAD, TU HILLCLIMB ROAD INTO GOODWOOD ROAD, PROCEED TO P.M.C. GRO ROUTE AND TURN RIGHT INTO HILLCLIMB ROAD, TURN LEFT INTO S KYLAMI ROAD, TURN LEFT INTO CIRCUIT ROAD AND TURN LEFT INT INTO ALBERT ROAD, TURN LEFT INTO CIRCUIT ROAD AND TURN LEFT INT CROSS INTO OLD MAIN ROAD AND TURN RIGHT INTO ANDERSON RO RANK AND RETURN TO WYEBANK ALONG THE SAME ROUTE.	ROAD, PROCEED TO PIONEER IRN RIGHT TO TRAFFORD ROAD, OUP AND RETURN BY THE SAME SUKUZA ROAD, TURN RIGHT INTO TO MALCOLM ROAD, TURN RIGHT I LEFT INTO RICHMOND ROAD,

		transport		0 A 7FTTF
		<b>transport</b> Department: Transport		GAZETTE LGKZNG29-2018- OCT
- Caloren	ALLAR SACHE	Province of KwaZulu-Natal		REGION: ALL
12.11	WYEBAN	K TO PINETOWN AND RETURN		
	AVENUE ALOE AVI WYEBANI INTO UMI WYBANK CRESCEN BOHMER GLENUGI	AND TURN LEFT INTO DAISY L ENUE AND LEFT INTO CHERRY K ROAD AND TURN RIGHT INTO JNGA ROAD,LEFT UMUNGA RO ROAD THEN TURN LEFT INTO NT AND RIGHT INTO GLAMIS R ROAD CROSS INTO HIGH STR E ROAD AND TURN RIGHT INT	EFT TO CIRCLE DRIVE, PROCEED A ANE AND TURN RIGHT INTO ALMONI ROAD,AND TURN RIGHT INTO CIRC D THUTHUKA DRIVE AND LEFT INTO DAD RIGHT MDONI CRESCENT, LEFT GLAMIS ROAD AND TURN RIGHT INTO DAD THEN TURN RIGHT INTO BOSSI EET,TURN RIGHT INTO CAMPBELL R O KINGS ROAD AND LEFT INTO AND URN BY THE SAME ROUTE TO WYBA	D AVENUE AND RIGHT INTO CLE DRIVE AND RIGHT INTO WYEBANK ROAD, RIGHT O GORDON PIRRIE STREET AND RIGHT INTO ROAD WHICH BECOMES ERSON ROAD INTO
	CRESCEN THUTHUH BOSSE S MANORS CRESCEN AND LEF ROAD AN	NT AND TURN LEFT INTO UMUI (A DRIVE AND LEFT INTO WYB TREET,RIGHT INTO BOHMER F ROAD AND RIGHT INTO DOON NT AND RIGHT INTO FERNLEIG F INTO MANORS ROAD,TURN F	FT INTO UMUNGA ROAD, THEN TURI NGA ROAD AND LEFT INTO WYBANK ANK ROAD, THEN LEFT INTO GLAMIS COAD THEN CROSS INTO HIGH SREE E ROAD, LEFT INTO BEARE DRIVE, C H ROAD LEFT INTO TYRONE SPY, RI RIGHT INTO GLENUGIE ROAD AND TU D INTO ANDERSON ROAD TAXI RANI	ROAD AND RIGHT INTO ROAD, TURN RIGHT INTO TAND RIGHT INTO ROSS TO JOIN FAIRVIEW GHT INTO PADFIELD ROAD JRN RIGHT INTO KINGS
	TURN RIC TURN RIC INTO KLC RIGHT IN ROAD AN ROAD,PR MAIN RO ROAD AN	GHT INTO ROCK AND TURN RIG GHT INTO KRANTZVIEW ROAD OFLANDS ROAD AND LEFT IN TO DAN PIENAAR ROAD,LEFT D RIGHT INTO IMPANGELE RO OCEED TO WILLINGDON AVEN AD,AND TURN LEFT INTO VILL/	GHT INTO DAHLIA DRIVE,RIGHT INTO GHT INTO WYBANK ROAD,RIGHT INT AND TURN LEFT INTO EDWIN SWALI TO BUCKINGHAM ROAD AND LEFT IN NTO DOUGLAS ROAD AND TURN LE AD,TURN LEFT INTO ABELIA ROAD A IUE TURN RIGHT INTO PIONEER ROA AGE ROAD LEFT INTO M13 AND TURI AD INTO ANDERSON TAXI RANK ANI	O MARIEVALE DRIVE AND ES ROAD AND PROCEED NTO EMOLWENI ROAD AND EFT INTO KLOOF FALLS AND RIGHT INTO CHURCH AD,PROCEED INTO OLD N LEFT INTO OLD MAIN
12.12	3. MOLWE	ENI TO WESTMEAD.		
	TO M13 T		IT TO INANDA RD. TURN LEFT OLD N AD LEFT TO TRAFFORD ROAD LEFT BY THE SAME ROUTE.	
12.13	1. MOLWE	ENI TO PINETOWN.		
	HILLCRES	ST THEN TURN LEFT TO OLD M	IT TO INANDA ROAD AND PROCEED IAIN ROAD AND LEFT TO M13 PROCI INDERSON RD. INTO ANDERSON RD	EED AND TURN LEFT INTO
12.14	2. MOLW	ENI TO NEW GERMANY.		
	TURN LEI RD. AND	T TO M13 AND TURN LEFT TO THEN TURN RIGHT TO LAUTH	IT TO INANDA ROAD PROCEED TURI OLD MAIN ROAD IN PINETOWN AND ROAD AND TURN LEFT TO CROMPT ( AND TURN AROUND AND RETURN	O TURN LEFT TO GLENUGIE ON STREET AND THEN LEFT

		<b>transport</b> Department: Transport		GAZETTE LGKZNG29-2018- OCT	
	SAME SAME	Province of KwaZulu-Natal		REGION: ALL	
1)	Application I	Number: APP0104816	2)	Gazette Number: LGKZNG29-2018-OCT	
3)	Applicant: D ID NO. 51022 Association:		4)	Applicant Address: P O BOX 138 LINK HILLS KWA-ZULU NATAL 3652	
5)	Existing Lice ID NO. NOT A	ence Holder: NOT APPLICABLE APPLICABLE	6)	Existing Licence Holder Address: NOT APPLICABLE	
7)	Type of appl	ication: NEW OPERATING LICENCE	8)	Operating Licence Number: NOTAVAILABL	E
9)	Vehicle Type	: MINIBUS	10)	1 X 15 (SEATED) + 0 (STANDING)	
,	Region: DUR				
12.1	INTO SMI STREET, TEACHEF AND BER PICK UP INTO KEN CIRCLE, F MUSGRA OFF. THE	TH STREET, PICK UP AND DROP OFF ALON PICK UP ALL COMMUTERS INTENDED TO B RS CENTRE, DURBAN RAILWAY STATION, C EA AREAS. THEN PROCEED INTO ALBERT AND DROP OFF AT DURBAN RAILWAY STA IT ROAD, PICK UP DROP AT GAME CITY PF PROCEED INTO FLORIDA ROAD. PICK UP A VE CENTRE, PROCEED AND TURN LEFT IN IN PROCEED AT BEREA CENTRE AND ALOI	NG SM BE CC GAME STRE TION, ROCEI ND D ITO (M NG BE	ECITY AND ALL THE WAY TO MORNINGSIDE EET PROCEED INTO (R102) UMNGENI ROAD, , PICK UP AND DROP OFF, THEN TURN LEFT	D D D D P
12.2	STREET, NORTH C UP OF PA RIGHT IN INTO WAI STREET,	LEFT INTO ALBERT STREET INTO UMGENI COAST ROAD, RIGHT INTO OLD NORTH COA ASSENGERS AND RETURN ALONG NORTH TO QUEEN STREET, RIGHT INTO RUSSELL RWICK AVENUE, RIGHT INTO ALICE STREE LEFT INTO BROOK STREET, RIGHT INTO T	ROAI AST R COAS STRE T, RIC	T INTO RUSSELL STREET, RIGHT INTO ALICI D, NO PICKING UP OF PASSENGERS, INTO ROAD TO RED HILL POST OFFICE, NO PICKIN ST ROAD, UMGENI ROAD, SOLDIERS WAY, EET, LEFT INTO LEOPOLD STREET, RIGHT GHT INTO MARKET ROAD, LEFT INTO WEST TRE LANE AND PROCEED TO RANK 82.	
12.3	FROM HIL TURN LEI ROAD TA	FT TO OLD MAIN ROAD AND THEN TURN R XI RANK AND RETURN TO HILLCREST TAX	IGHT	OLD MAIN ROAD, TURN LEFT TO M13 AND TO ANDERSON ROAD AND INTO ANDERSON IK.	١
12.4	FROM MC INTO M13 BEREA R UNIVERS	3 AND LEFT INTO N3 AT PARADISE VALLEY OAD NORTH, INTO OLD DUTCH ROAD, TUF ITY AVENUE, RIGHT TO LANCERS ROAD, F 'ED TAXI RANK.	AND RN RIC		F
	STREET,		D DIR	AVENUE / MARKET ROAD, LEFT INTO WEST RECTLY TO THE WESTERN FREEWAY (N3) AI UTE IN THE OPPOSITE DIRECTION.	ND
12.5	FROM MC	NI TO HILLCREST. DLWENI TAXI RANK TURN RIGHT TO INAND D TO A TAXI STOP NEAR BUS TOYOTA ANI ST TAXI RANK AND RETURN TO MOLWENI	D THE		

		transport		GAZETTE
22		Department:		LGKZNG29-2018-
		Transport Province of KwaZulu-Natal		OCT
	AUTE SAL			REGION: ALL
12.6	MOLWEN	II TO KLOOF		
	RIGHT IN KLOOF F	DEWENI TAXI RANK TURN RIGHT TO IN TO BRIDLE ROAD AND PROCEED PAST ALLS ROAD INTO CHURCH ROAD TURN AND RETURN.	KRANSKLOOF NATURE RESE	RVE PROCEED ON
12.7	MOLWEN	I TO WATERFALL.		
	TURN RIG	DEWENI TAXI RANK, TURN RIGHT TO IN SHT TO ROCK ROAD AND THEN TURN ALL TAXI RANK AND THEN BACK TO MO	RIGHT INTO INANDA ROAD AN	D DRIVE INTO
12.8	WYEBANI	K TO DURBAN AND RETURN.		
	SANDER LEFT INT DURBAN, ROAD,RIC RANK AT RETURN	DEWENI TAXI RANK PROCEED BY WYB ROAD,TURN LEFT INTO CONVENTRY A O OLD MAIN ROAD,TURN RIGHT INTO S LEFT INTO BEREA ROAD NORTH,PROC GHT INTO UNIVERSITY AVENUE,RIGHT WILLS ROAD TAXI RANK. ALONG WARWICK AVENUE/MARKET R	VENUE, TURN RIGHT INTO SHI STAPLETON ROAD, LEFT INTO CEED TO JOIN OLD DUTCH RC INTO LANCERS LANE, RIGHT II OAD, LEFT INTO WEST STREET	EPSTONE ROAD, TURN M13 JOIN N3 TOWARDS DAD, RIGHT INTO MARKET NTO WILLS ROAD AND
		ND PROCEED DIRECTLY INTO WESTE		RN TO MOLWENI TAXI
12.9	WYEBAN	K TO NEW GERMANY - PINETOWN AN	D RETURN	
	TURN RIG ROAD, TH SHEPSTC INTO ESC RIGHT IN OPPENHE BEVISS R HENWOO STREET, RIGHT IN ON MOOE ANDERSC	EBANK TAXI RANK TURN LEFT TO HIL GHT INTO HILLTOP ROAD, TURN RIGHT IEN CROSS INTO SANDER ROAD AND INE ROAD, RIGHT INTO BLASE ROAD A OM ROAD, LEFT VALLEY VIEW ROAD, TO OTTO VOLEK ROAD, THEN PROCEE TO ESCOM ROAD, LEFT INTO SUFFER EIMER STREET, LEFT INTO DEVON RO OAD, LEFT INTO CHERRY ROAD, LEFT D ROAD TO REJOIN CHERRY ROAD, LEFT INTO HALIFAX ROAD TO REJOIN TO SCOTT ROAD, LEFT INTO MANORS DIE STREET, RIGHT INTO HILL STREET DN ROAD TAXI RANK AND RETURN TO	INTO WYEBANK ROAD, AND T TURN LEFT INTO CONVENTRY ND TURN RIGHT INTO CHELSI RIGHT INTO LENNER ROAD, LI ED ON STAPLETON ROAD, RIG T STREET, RIGHT INTO MASON AD RIGHT INTO OPPENHEIMEF INTO HENWOOD ROAD AND T EFT INTO CHERRY ROAD, LEF N CROMPTON STREET ALONG ROAD, LEFT INTO GLENUGIE I THEN JOIN ANDERSON ROAD	URN LEFT INTO GLAMIS AVENUE AND LEFT INTO EA AVENUE AND LEFT EFT INTO FALCON ROAD, HT INTO OLD MAIN ROAD, STREET, RIGHT INTO URN AROUND ON T INTO CROMPTON CROMPTON STREET, ROAD, THEN PROCEED AND RANK AT
12.10	9 WYEBA	NK AND WESTMEAD AND RETURN		
	TURN BA ROAD, TU HILLCLIM ROUTE A KYLAMI R INTO ALB CROSS IN	EBANK TAXI RANK TURN RIGHT INTO CK BY THE SAME ROAD AND TURN RIG RN LEFT INTO M13 AND RIGHT INTO F B ROAD INTO GOODWOOD ROAD, PRO ND TURN RIGHT INTO HILLCLIMB ROA OAD, TURN LEFT INTO CIRCUIT ROAD ERT ROAD, TURN LEFT INTO WESTME ITO OLD MAIN ROAD AND TURN RIGHT D RETURN TO WYEBANK ALONG THE	GHT INTO WYEBANK ROAD, PR RICHMOND ROAD, TURN RIGHT DCEED TO P.M.C. GROUP AND D, TURN LEFT INTO SUKUZA R AND TURN LEFT INTO MALCO AD ROAD AND TURN LEFT INT INTO ANDERSON ROAD INTO	OCEED TO PIONEER TO TRAFFORD ROAD, RETURN BY THE SAME OAD, TURN RIGHT INTO LM ROAD, TURN RIGHT O RICHMOND ROAD,

		<b>transport</b> Department: Transport Province of KwaZulu-Nata	I	GAZETTE LGKZNG29-2018- OCT
12.11	WYEBAN	K TO PINETOWN AND RETU		REGION: ALL
	8.1 FROM AVENUE ALOE AVI WYEBAN INTO UMI WYBANK CRESCEI BOHMER GLENUGI	I WYEBANK TAXI RANK TUF AND TURN LEFT INTO DAIS ENUE AND LEFT INTO CHEF K ROAD AND TURN RIGHT I JNGA ROAD,LEFT UMUNGA ROAD THEN TURN LEFT IN NT AND RIGHT INTO GLAMIS ROAD CROSS INTO HIGH S E ROAD AND TURN RIGHT	RN LEFT TO CIRCLE DRIVE, PROCEED A Y LANE AND TURN RIGHT INTO ALMON RRY ROAD, AND TURN RIGHT INTO CIRC NTO THUTHUKA DRIVE AND LEFT INTO A ROAD RIGHT MDONI CRESCENT, LEFT ITO GLAMIS ROAD AND TURN RIGHT INT S ROAD THEN TURN RIGHT INTO BOSSI STREET, TURN RIGHT INTO CAMPBELL F INTO KINGS ROAD AND LEFT INTO AND RETURN BY THE SAME ROUTE TO WYBA	D AVENUE AND RIGHT INTO CLE DRIVE AND RIGHT INTO WYEBANK ROAD, RIGHT UMUNGA ROAD, RIGHT TO GORDON PIRRIE E STREET AND RIGHT INTO ROAD WHICH BECOMES ERSON ROAD INTO
	CRESCEI THUTHUH BOSSE S MANORS CRESCEI AND LEF ROAD AN	NT AND TURN LEFT INTO U (A DRIVE AND LEFT INTO W TREET,RIGHT INTO BOHME ROAD AND RIGHT INTO DC NT AND RIGHT INTO FERNL I INTO MANORS ROAD,TUR	N LEFT INTO UMUNGA ROAD, THEN TUR MUNGA ROAD AND LEFT INTO WYBANK VYBANK ROAD, THEN LEFT INTO GLAMIS R ROAD THEN CROSS INTO HIGH SREE DONE ROAD, LEFT INTO BEARE DRIVE, C EIGH ROAD LEFT INTO BEARE DRIVE, C RIGHT INTO GLENUGIE ROAD AND TU COAD INTO ANDERSON ROAD TAXI RAN IK.	ROAD AND RIGHT INTO ROAD, TURN RIGHT INTO TAND RIGHT INTO ROSS TO JOIN FAIRVIEW GHT INTO PADFIELD ROAD JRN RIGHT INTO KINGS
	TURN RIG TURN RIG INTO KLC RIGHT IN ROAD AN ROAD, PR MAIN RO, ROAD AN	GHT INTO ROCK AND TURN GHT INTO KRANTZVIEW RO OOFLANDS ROAD AND LEFT TO DAN PIENAAR ROAD,LE ID RIGHT INTO IMPANGELE OCEED TO WILLINGDON A' AD,AND TURN LEFT INTO V	N RIGHT INTO DAHLIA DRIVE, RIGHT INTO RIGHT INTO WYBANK ROAD, RIGHT INT AD AND TURN LEFT INTO EDWIN SWALI INTO BUCKINGHAM ROAD AND LEFT IN FT INTO DOUGLAS ROAD AND TURN LE ROAD, TURN LEFT INTO ABELIA ROAD A VENUE TURN RIGHT INTO PIONEER ROA ILLAGE ROAD LEFT INTO M13 AND TUR ROAD INTO ANDERSON TAXI RANK AND	O MARIEVALE DRIVE AND ES ROAD AND PROCEED NTO EMOLWENI ROAD AND FT INTO KLOOF FALLS AND RIGHT INTO CHURCH AD,PROCEED INTO OLD N LEFT INTO OLD MAIN
12.12	3. MOLWI	ENI TO WESTMEAD.		
	TO M13 T LEFT ALE	URN RIGHT TO RICHMOND	RIGHT TO INANDA RD. TURN LEFT OLD N ROAD LEFT TO TRAFFORD ROAD LEFT RN BY THE SAME ROUTE.	
12.13	1. MOLWI	ENI TO PINETOWN.		
	HILLCRES OLD MAIN TO MOLV	ST THEN TURN LEFT TO OL N ROAD AND TURN RIGHT 1 VENI.	RIGHT TO INANDA ROAD AND PROCEED D MAIN ROAD AND LEFT TO M13 PROCI TO ANDERSON RD. INTO ANDERSON RE	EED AND TURN LEFT INTO
12.14	2. MOLWI	ENI TO NEW GERMANY.		
	TURN LE RD. AND	FT TO M13 AND TURN LEFT THEN TURN RIGHT TO LAU	IGHT TO INANDA ROAD PROCEED TUR TO OLD MAIN ROAD IN PINETOWN AND TH ROAD AND TURN LEFT TO CROMPT ANY AND TURN AROUND AND RETURN	O TURN LEFT TO GLENUGIE ON STREET AND THEN LEFT

		<b>transport</b> Department: Transport Province of KwaZulu-Natal		GAZETTE LGKZNG29-2018- OCT REGION: ALL
1)	Application N	lumber: APP0104817	2)	Gazette Number: LGKZNG29-2018-OCT
3)	Applicant: B ID NO. 61030 Association:		4)	Applicant Address: P.O. BOX16 HAMMERSDALE 3670
5)	Existing Lice ID NO. NOT A	nce Holder: NOT APPLICABLE APPLICABLE	6)	Existing Licence Holder Address: NOT APPLICABLE
7)	Type of appli	cation: NEW OPERATING LICENCE	8)	<b>Operating Licence Number:</b> NOTAVAILABLE
9) 11)	Vehicle Type Region: DUR		10)	1 X 15 (SEATED) + 0 (STANDING)
12.1	INTO SMI STREET, I TEACHER AND BERI PICK UP A INTO KEN CIRCLE, F MUSGRA OFF. THE	TH STREET, PICK UP AND DROP OFF ALOI PICK UP ALL COMMUTERS INTENDED TO I IS CENTRE, DURBAN RAILWAY STATION, O EA AREAS. THEN PROCEED INTO ALBERT AND DROP OFF AT DURBAN RAILWAY STA IT ROAD, PICK UP DROP AT GAME CITY PF PROCEED INTO FLORIDA ROAD. PICK UP A VE CENTRE, PROCEED AND TURN LEFT IN N PROCEED AT BEREA CENTRE AND ALO	NG SM BE CC BAME STRE TION, ROCEI ND D ITO (M NG BE	CITY AND ALL THE WAY TO MORNINGSIDE ET PROCEED INTO (R102) UMNGENI ROAD, PICK UP AND DROP OFF, THEN TURN LEFT
12.2	STREET, NORTH C UP OF PA RIGHT IN INTO WAF	LEFT INTO ALBERT STREET INTO UMGENI OAST ROAD, RIGHT INTO OLD NORTH CO/ SSENGERS AND RETURN ALONG NORTH TO QUEEN STREET, RIGHT INTO RUSSELL	ROAI AST R COAS STRE T, RIC	EET, LEFT INTO LEOPOLD STREET, RIGHT GHT INTO MARKET ROAD, LEFT INTO WEST
12.3	FROM HIL TURN LEF		IGHT	OLD MAIN ROAD, TURN LEFT TO M13 AND TO ANDERSON ROAD AND INTO ANDERSON K.
12.4	FROM MC INTO M13 BEREA RC UNIVERSI ALLOCAT RETURN. FROM WI STREET,	AND LEFT INTO N3 AT PARADISE VALLEY DAD NORTH, INTO OLD DUTCH ROAD, TUF TY AVENUE, RIGHT TO LANCERS ROAD, F ED TAXI RANK. LLS ROAD TAXI RANK, RIGHT INTO WARV	AND RN RIC RIGHT VICK A	INTO WILLS ROAD PROCEED INTO THE AVENUE / MARKET ROAD, LEFT INTO WEST ECTLY TO THE WESTERN FREEWAY (N3) AND
12.5	MOLWEN FROM MC PROCEEL	II TO HILLCREST.	DA RO	AD AND TURN LEFT OLD MAIN ROAD (R103) N TURN BACK AT ASHLEY DRIVE TO

	<b>transport</b> Department:         Transport         Province of KwaZulu-Natal	GAZETTE LGKZNG29-2018- OCT REGION: ALL
12.6	MOLWENI TO KLOOF	
	FROM MOLWENI TAXI RANK TURN RIGHT TO INANDA ROAD AND TUR RIGHT INTO BRIDLE ROAD AND PROCEED PAST KRANSKLOOF NATU KLOOF FALLS ROAD INTO CHURCH ROAD TURN RIGHT INTO OLD MA CENTRE AND RETURN.	RE RESERVE PROCEED ON
12.7	MOLWENI TO WATERFALL.	
	FROM MOLWENI TAXI RANK, TURN RIGHT TO INANDA ROAD AND TUR TURN RIGHT TO ROCK ROAD AND THEN TURN RIGHT INTO INANDA R WATERFALL TAXI RANK AND THEN BACK TO MOLWENI TAXI RANK AL	ROAD AND DRIVE INTO
12.8	WYEBANK TO DURBAN AND RETURN.	
	FROM MOLWENI TAXI RANK PROCEED BY WYBANK ROAD, TURN LEFT SANDER ROAD, TURN LEFT INTO CONVENTRY AVENUE, TURN RIGHT I LEFT INTO OLD MAIN ROAD, TURN RIGHT INTO STAPLETON ROAD, LEF DURBAN, LEFT INTO BEREA ROAD NORTH, PROCEED TO JOIN OLD DU ROAD, RIGHT INTO UNIVERSITY AVENUE, RIGHT INTO LANCERS LANE RANK AT WILLS ROAD TAXI RANK. RETURN ALONG WARWICK AVENUE/MARKET ROAD, LEFT INTO WEST STREET AND PROCEED DIRECTLY INTO WESTERN FREEWAY (N3)AN RANKALONG THE SAME ROUTE IN THE OPPOSITE DIRECTION.	INTO SHEPSTONE ROAD, TURN FT INTO M13 JOIN N3 TOWARDS UTCH ROAD, RIGHT INTO MARKET , RIGHT INTO WILLS ROAD AND
12.9	WYEBANK TO NEW GERMANY - PINETOWN AND RETURN	
	FROM WYEBANK TAXI RANK TURN LEFT TO HILLTOP ROAD, AND TUR TURN RIGHT INTO HILLTOP ROAD, TURN RIGHT INTO WYEBANK ROA ROAD, THEN CROSS INTO SANDER ROAD AND TURN LEFT INTO CON SHEPSTONE ROAD, RIGHT INTO BLASE ROAD AND TURN RIGHT INTO INTO ESCOM ROAD, LEFT VALLEY VIEW ROAD, RIGHT INTO LENNER RIGHT INTO OTTO VOLEK ROAD, THEN PROCEED ON STAPLETON RO RIGHT INTO ESCOM ROAD, LEFT INTO SUFFERT STREET, RIGHT INTO OPPENHEIMER STREET, LEFT INTO DEVON ROAD RIGHT INTO OPPEI BEVISS ROAD, LEFT INTO CHERRY ROAD, LEFT INTO HENWOOD ROA HENWOOD ROAD TO REJOIN CHERRY ROAD, LEFT INTO CHERRY RO STREET, RIGHT INTO HALIFAX ROAD TO REJOIN CROMPTON STREET RIGHT INTO SCOTT ROAD, LEFT INTO MANORS ROAD, LEFT INTO GLI ON MOODIE STREET, RIGHT INTO HILL STREET THEN JOIN ANDERSC ANDERSON ROAD TAXI RANK AND RETURN TO WYBANK ALONG THE	D, AND TURN LEFT INTO GLAMIS IVENTRY AVENUE AND LEFT INTO O CHELSEA AVENUE AND LEFT ROAD, LEFT INTO FALCON ROAD, DAD, RIGHT INTO OLD MAIN ROAD, O MASON STREET, RIGHT INTO NHEIMER STREET, RIGHT INTO AD AND TURN AROUND ON DAD, LEFT INTO CROMPTON I ALONG CROMPTON STREET, ENUGIE ROAD, THEN PROCEED ON ROAD AND RANK AT
12.10	9 WYEBANK AND WESTMEAD AND RETURN	
	FROM WYEBANK TAXI RANK TURN RIGHT INTO FANNIN ROAD, PROC TURN BACK BY THE SAME ROAD AND TURN RIGHT INTO WYEBANK R ROAD, TURN LEFT INTO M13 AND RIGHT INTO RICHMOND ROAD, TUR HILLCLIMB ROAD INTO GOODWOOD ROAD, PROCEED TO P.M.C. GRO ROUTE AND TURN RIGHT INTO HILLCLIMB ROAD, TURN LEFT INTO SU KYLAMI ROAD, TURN LEFT INTO CIRCUIT ROAD AND TURN LEFT INTO INTO ALBERT ROAD, TURN LEFT INTO WESTMEAD ROAD AND TURN I CROSS INTO OLD MAIN ROAD AND TURN RIGHT INTO ANDERSON RO RANK AND RETURN TO WYEBANK ALONG THE SAME ROUTE.	ROAD, PROCEED TO PIONEER RN RIGHT TO TRAFFORD ROAD, DUP AND RETURN BY THE SAME JKUZA ROAD, TURN RIGHT INTO D MALCOLM ROAD, TURN RIGHT LEFT INTO RICHMOND ROAD,

	24	transport		0 A 3FTTF
		transport Department:		GAZETTE
		Transport Province of KwaZulu-Natal		OCT
	SAM			REGION: ALL
12.11	WYEBAN	K TO PINETOWN AND RETURN		
	AVENUE ALOE AV WYEBAN INTO UM WYBANK CRESCEI BOHMER GLENUGI	WYEBANK TAXI RANK TURN LEFT TO CIRC AND TURN LEFT INTO DAISY LANE AND TUR ENUE AND LEFT INTO CHERRY ROAD, AND K ROAD AND TURN RIGHT INTO THUTHUKA JNGA ROAD, LEFT UMUNGA ROAD RIGHT M ROAD THEN TURN LEFT INTO GLAMIS ROA IT AND RIGHT INTO GLAMIS ROAD THEN TU ROAD CROSS INTO HIGH STREET, TURN RI E ROAD AND TURN RIGHT INTO KINGS ROA DN ROAD TAXI RANK AND RETURN BY THE	RN RIGHT INTO ALMOND A TURN RIGHT INTO CIRCLI DRIVE AND LEFT INTO W DONI CRESCENT, LEFT U D AND TURN RIGHT INTO JRN RIGHT INTO BOSSE S GHT INTO CAMPBELL RO D AND LEFT INTO ANDEF	AVENUE AND RIGHT INTO E DRIVE AND RIGHT INTO YEBANK ROAD, RIGHT MUNGA ROAD, RIGHT GORDON PIRRIE STREET AND RIGHT INTO AD WHICH BECOMES SSON ROAD INTO
	CRESCEI THUTHUH BOSSE S MANORS CRESCEI AND LEF ROAD AN	WYBANK TAXI RANK TURN LEFT INTO UMU IT AND TURN LEFT INTO UMUNGA ROAD AI (A DRIVE AND LEFT INTO WYBANK ROAD, TI TREET, RIGHT INTO BOHMER ROAD THEN C ROAD AND RIGHT INTO DOONE ROAD, LEF IT AND RIGHT INTO FERNLEIGH ROAD LEF I INTO MANORS ROAD, TURN RIGHT INTO G D LEFT INTO ANDERSON ROAD INTO ANDE UTE TO WYBANK TAXI RANK.	ND LEFT INTO WYBANK RU HEN LEFT INTO GLAMIS R ROSS INTO HIGH SREET I INTO BEARE DRIVE,CRC I INTO TYRONE SPY,RIGH LENUGIE ROAD AND TUR	OAD AND RIGHT INTO OAD, TURN RIGHT INTO AND RIGHT INTO OSS TO JOIN FAIRVIEW IT INTO PADFIELD ROAD N RIGHT INTO KINGS
	TURN RIG TURN RIG INTO KLC RIGHT IN ROAD AN ROAD,PR MAIN RO, ROAD AN	WYBANK TAXI RANK TURN RIGHT INTO DA GHT INTO ROCK AND TURN RIGHT INTO WY GHT INTO KRANTZVIEW ROAD AND TURN LE IOFLANDS ROAD AND LEFT INTO BUCKINGI TO DAN PIENAAR ROAD,LEFT INTO DOUGLA D RIGHT INTO IMPANGELE ROAD,TURN LEI OCEED TO WILLINGDON AVENUE TURN RIG AD,AND TURN LEFT INTO VILLAGE ROAD LE D RIGHT INTO ANDERSON ROAD INTO AND O WYBANK TAXI RANK.	BANK ROAD, RIGHT INTO EFT INTO EDWIN SWALES HAM ROAD AND LEFT INTO AS ROAD AND TURN LEFT FT INTO ABELIA ROAD AN GHT INTO PIONEER ROAD FT INTO M13 AND TURN L	MARIEVALE DRIVE AND ROAD AND PROCEED D EMOLWENI ROAD AND INTO KLOOF FALLS D RIGHT INTO CHURCH PROCEED INTO OLD LEFT INTO OLD MAIN
12.12	3. MOLWI	ENI TO WESTMEAD.		
	TO M13 T	DLWENI TAXI RANK TURN RIGHT TO INANDA URN RIGHT TO RICHMOND ROAD LEFT TO XANDER ROAD AND RETURN BY THE SAME	TRAFFORD ROAD LEFT TO	
12.13	1. MOLWI	ENI TO PINETOWN.		
	HILLCRE	DLWENI TAXI RANK TURN RIGHT TO INANDA ST THEN TURN LEFT TO OLD MAIN ROAD AI I ROAD AND TURN RIGHT TO ANDERSON R /ENI.	ND LEFT TO M13 PROCEE	D AND TURN LEFT INTO
12.14	2. MOLWI	ENI TO NEW GERMANY.		
	TURN LE RD. AND	DLWENI TAXI RANK TURN RIGHT TO INANDA FT TO M13 AND TURN LEFT TO OLD MAIN R THEN TURN RIGHT TO LAUTH ROAD AND T STONE RD. TO NEW GERMANY AND TURN A	OAD IN PINETOWN AND T JRN LEFT TO CROMPTON	URN LEFT TO GLENUGIE I STREET AND THEN LEFT

			<b>transport</b> Department: Transport Province of KwaZulu-Natal			GAZETTE LGKZNG29-2018- OCT REGION: ALL
1)	Applic	ation	Number: APP0104822		2)	Gazette Number: LGKZNG29-2018-OCT
3)	Applic ID NO.	ant: 🗆 2005/	DEEZ TRANS & GENERAL SEF 144854/23 CHATSWORTH MINIBUS ASSO		4)	Applicant Address: 94 SYRINGA DRIVE KHARWASTON DURBAN KWA ZULU NATAL 4001
5)			nce Holder: NOT APPLICABLE APPLICABLE		6)	Existing Licence Holder Address: NOT APPLICABLE
7)	INCRE	ASE II	cation: RENEWAL AND COV A CARRYING CAPACITY	ND	8)	Operating Licence Number: LGKZN1203000119
9)			: MIDIBUS		10)	1 X 21 (SEATED) + 0 (STANDING)
11)			GIZMU 2			
12.1	RID CH, RO ARI MO SH,	OGE CE ATSW AD 702 ENA P ORCR ALLCF	ENTRE IN LINK ROAD, TURN RI ORTH CIRCLE, LEFT INTO CRC 2, LEFT INTO ROAD 701, RIGHT ARK DRIVE, DIRECT TO MOOR OSS DRIVE, RIGHT INTO KLAA	IGHT INTO JO FTDENE DR I INTO ROAD CROSS DRIV NRWATER RO	OYHUI (IVE, R ) 751,   VE, RI( )AD, F	RE IN JOYHURST STREET TO SHALLCROSS RST STREET, TURN RIGHT INTO RIGHT INTO MONTDENE DRIVE, LEFT INTO RIGHT INTO MOORTON DRIVE, LEFT INTO GHT INTO CROSSMOOR DRIVE, LEFT INTO RIGHT INTO LINK ROAD, UP UNTIL SAME ROUTE TO CHECKERS CENTRE IN
12.2	2 FROM PRIVATE RANKING FACILITIES: CHECKERS CENTRE IN JOYHURST STREET TO LOTUS GARAGE IN CHATSWORTH MAIN ROAD. RIGHT BHAKTIVEDANTA SWAMI CIRCLE, RIGHT INTO MAIN STREET, DIRECT INTO FLORENCE NIGHTINGALE DRIVE, LEFT INTO SUNSET AVENUE, LEFT INTO ERICA AVENUE, RIGHT INTO SYRINGA AVENUE, LEFT INTO WOOHURST DRIVE, RIGHT INTO COLLIER AVENUE, LEFT INTO CHATSWORTH MAIN ROAD, AND PROCEED TO LOTUS GARAGE AND RETURN ALONG THE FORWARD ROUTE IN				IN STREET, DIRECT INTO FLORENCE INTO ERICA AVENUE, RIGHT INTO SYRINGA LLIER AVENUE, LEFT INTO CHATSWORTH TURN ALONG THE FORWARD ROUTE IN	
12.3	FRO SHO RIC RIC INT	OM PR OPPIN GHT IN GHT IN TO SUM	G MALL. TO JOYHURST STREET, RIGHT TO SILVERGLEN DRIVE, DIREC IMERFIELD ROAD, LEFT INTO	CHECKERS ( I INTO CHAT CT INTO BUL PELICAN DR	CENTF SWOF L-BUL RIVE, L	RE IN JOYHURST STREET TO SILVERGLEN RTH CIRCLE, LEFT INTO CROFTDENE DRIVE, L DRIVE, LEFT INTO HAVENSIDE DRIVE, LEFT EFT INTO SILVERGLEN DRIVE, AND PROCEED G THE FORWARD ROUTE IN REVERSE TO
12.4	FR( INT HIG	OM CH O CHA	TSDENE STREET, RIGHT INTO , RIGHT INTO CROSSMOOR D	ST STREET, D FLORENCE RIVE, LEFT I	CHAT E NIGH NTO N	ATSWORTH, TO DURBAN: SWORTH, RIGHT INTO MAIN STREET, LEFT ITINGALE DRIVE, LEFT INTO HIGGINSON MOORCROSS DRIVE, LEFT INTO ROAD 1124 UP TURN ALONG ROAD 1124, LEFT INTO
	LEF ARI RIG INT HIG FRI STF ALF	TINT ENA P GHTIN OPEL GINS EEWA GHTIN REET, FRED,	D ROAD 701, RIGHT INTO 702, ARK DRIVE, LEFT INTO CHATS TO WOODHURST DRIVE, INTO ICAN DRIVE, LEFT INTO HAVE DN HIGHWAY, INTO GRIMBYS I (, LEFT INTO MOORE ROAD, R TO SOLDIERS WAY, RIGHT INT THEN LEFT INTO PRINCE EDW	RIGHT INTO WORTH CIR COLLIER AV NSIDE DRIVE ROAD, LEFT GGHT INTO V TO PINE STR VARD STREE	ROAE CLE, F /ENUE E, RIG INTO VARW EET R	NTO MOORTON DRIVE, LEFT INTO ROAD 751, D 502, LEFT INTO ROAD 501, RIGHT INTO RIGHT INTO MAIN STREET, INTO ROAD 301, E, RIGHT INTO CHATSWORTH MAIN ROAD, SHT INTO IMPALA DRIVE, RIGHT INTO SOUTH COAST ROAD, RIGHT INTO SOUTHERN VICK AVENUE, RIGHT INTO ALICE STREET, RANK NO. 84 OR ALTERNATIVELY INTO ALBERT O RANK 116 AND RETURN ALONG PRINCE AY AND RETURN ALONG THE FORWARD

		<b>transport</b> Department: Transport Province of KwaZulu-Natal			GAZETTE LGKZNG29-2018- OCT REGION: ALL
1)	Application I	Number: APP0104823	2)	Gazette Number: LGP	KZNG29-2018-OCT
3)	Applicant: M ID NO. 66110	A NZAMA	4)	Applicant Address: 001 FIKELA RD 1820 INCHANGA, CA <sup>T</sup> KWA ZULU NATAL 4031	TO RIDGE
5)	Existing Lice ID NO. NOT A	ence Holder: NOT APPLICABLE APPLICABLE	6)	Existing Licence Hole NOT APPLICABLE	der Address:
7)	Type of appl	ication: NEW OPERATING LICENCE	8)	Operating Licence N	umber: NOTAVAILABLE
9) 11)	Vehicle Type Region: DUR		10)	1 X 13 (SEATED) + 0	(STANDING)
	STOP, WH 2.ON THE PICKED U RANK. 3.ON THE OR M13 4.ENTRY OF THE L 5.WITHOU ROUTE, A DOWN OF BE SUPPI 6.AT RAN ACCOMO ELSEWHE 7.RANK P MUNICIPA PIETERM. 8.THE ALI HAS BEEI SHOULD DUE TO I THE BOAI RETURNE 9.PICKING SHOPPIN 10.THE VI LIABILITY	NGERS MAY BE PICKED UP AND/OR SET DA HICH SHALL EXCLUDE BUS STOPS. INBOUND TRIP TO DURBAN, PINETOWN A JP END ROUTE FROM ENTERING THE N3 C RETURN TRIP TO FREDVILLE, NO PASSEN OR RANKING ON PRIVATE PROPERTY IS N ANDLORD, A COPY OF WHICH MUST BE SU JT HAVING ENTERED INTO AN AGREEMEN AS CONTEMPLATED BY SECTION 88(2)(B) C PASSENGERS ON SUCH ROUTE IS NOT F LIED TO THE BOARD. JKS, WHETHER ON – STREET OR OFF – ST DATED IN THE DEMARCATED AREA MAY C ERMITS OR LETTERS OF AUTHORITY MUS AL AREAS, IN PARTICULAR MAJOR TOWNS ARITZBURG AND DURBAN. LOCATION OF ANY ROUTE OR PORTION ON N APPROVED AND ALLOCATED IN GOOD F IT TRANSPIRE THAT THE ROUTE OR PORT THAVING BEEN APPROVED BASED ON INC RD OR AS A RESULT OF AN ERROR. IN SU ED TO THE BOARD FOR CORRECTION. G UP OR SETTING DOWN OF PASSENGERS G CENTRE IS SPECIFICALLY FORBIDDEN. EHICLE MUST BE COVERED BY MOTOR VE INSURANCE	ND PI PR M1: NGER: JPPLI T WIT PERMI PERMI REET OCCUP T BE AND F A RC AITH Z CORR CORR CON T CON T CON T CON T CON T CON T	ETERMARITZBURG NG 3, UNTIL REACHING TH S MAY BE SET DOWN ERMITTED WITHOUT V ED TO THE BOARD. H OTHER OPERATOR: T 22 OF 2000, THE PIC TTED. A COPY OF SUC , ONLY THE TAXIS TH/ PY THE RANK, EXCESS PRODUCED IN RESPE CITIES SUCH AS PINE DUTE IS SUBJECT TO AND THAT SUCH ROU' HEREOF WILL, OR HA ECT OR FALSE INFOR STANCE THE OPERAT THE N3 AND / OR NEAF E INSURANCE AS WEL	D PASSENGERS MAY BE HE DESTINATION TAXI UNTIL LEAVING THE N3 WRITTEN PERMISSION S ON A COMMON KING UP OR SETTING CH AGREEMENT MUST AT CAN BE S VEHICLES MUST HOLD CT OF ALL RANKS IN TOWN, THE CONDITION THAT IT TE WILL BE INVALID S CAUSED CONFLICT MATION SUPPLIED TO ING LICENCE MUST BE R THE PAVILLION L AS PERSONAL
12.2	SETTING	EDVILLE TAXI ASSOCIATION TO POINTS W DOWN OF PASSENGERS EN ROUTE.			
12.3	INTO P 24 PLAZA, LI RIGHT IN AVENUE, WHICH R INTO LAN	LE INCHANGA TO DURBAN FROM FREDVIL IS LEFT INTO N3 AND PROCEED ALONG N3 EFT INTO BEREA ROAD NORTH, DROPPING TO MARKET ROAD RIGHT INTO SERVICE R RIGHT INTO LANCERS ROAD, LEFT INTO V ANK PERMITS HAVE BEEN ISSUED (500/28) ICERS ROAD, LEFT INTO WARWICK AVENU RIVE BACK AS PER THE FORWARD ROUTI	B TOW B PAS OAD I VILLS 9, 600 IE, LE	ARDS DÚRBAN, PASS SENGERS, BECOMING BEHIND ENGLISH MAF ROAD AND RANK AT /609) AND RETURN FR FT INTO CANONGATE	MARIANHIL TOLL S OLD DUTCH ROAD, RKET, JOIN UNIVERSITY APPROVED RANKS FOR OM WILLS ROAD, LEFT
12.4	PROCEEL	REDVILLE TAXI RANK, TURN RIGHT INTO P D ALONG P385 TOWARDS HAMMARSDALE, AND RETURN ALONG THE SAME ROUTE T	TURN	N LEFT INTO KELLY RO	DAD AND RANK OUTSIDE

	<b>transport</b> Department:         Transport         Province of KwaZulu-Natal	GAZETTE LGKZNG29-2018- OCT REGION: ALL
12.5	FREDVILLE INCHANGA TO CATO RIDGE ABATTOIR FROM FREDVILLE TAXI RANK TURN RIGHT INTO P1-3/ R103 TUR DRIVE TOWARD CATO RIDGE ABATTOIR AND RANK AT THE ABA RETURN ALONG THE SAME ROUTE TO FREDVILLE IN REVERSE	ATTOIR,
12.6	FROM FREDVILLE TAXI RANK, TURN RIGHT INTO P1-3 / R103 PA CATO RIDGE DROPPING PASSENGERS, RIGHT INTO N3, RIGHT AROUND AT CAMPERDOWN MAGISTRATE COURT PROCEED AL TOWARDS PIETERMARITZBURG. FROM THE N3 TURN LEFT INTO STREET, RIGHT INTO EAST STREET, LEFT INTO PIETERMARITZ RIGHT INTO BERG STREET AND PROCEED TO THE TAXI RANK A STREET AND RETURN INTO AND ALONG BERG STREET, RIGHT GREYTOWN ROAD, RIGHT INTO ON RAMP INTO AND ALONG TH FOLLOW THE FORWARD ROUTE IN REVERSE TO FREDVILLE.	INTO P418, RIGHT INTO P1-3, TURN ONG P1, REJOIN N3 AT UMLAAS ROAD O OLD GREYTOWN ROAD/ CHURCH STREET, RIGHT INTO PINE STREET, AT CORNER OF BERG AND RETIEF INTO EAST STREET, LEFT INTO OLD
12.7	4. FREDVILLE INCHANGA TO HILLCREST 4.1.FROM FREDVILLE TAXI RANK, TURN RIGHT INTO P1-3M, LEF M13, LEFT INTO KASSIER ROAD DROPPING PASSENGERS, RIGH TOWARDS HILLCREST, LEFT INTO INANDA ROAD (M33), RIGHT I RETURN ALONG THE SAME ROUTE TO FREDVILLE IN REVERSE 4.2 FROM FREDVILLE TAXI RANK, TURN LEFT INTO P1-3 PROCE HILLCREST PASS DRUMMOND, BOTHA'S HILL DROPPING PASSE RIGHT INTO HILLCREST TAXI RANK AND RETURN ALONG THE S REVERSE.	HT INTO OLD MAIN ROAD (R103) NTO HILLCREST TAXI RANK AND ED ALONG P1-3/ R103 TOWARDS ENGERS LEFT INTO INANDA ROAD,
12.8	FROM FREDVILLE INCHANGA TO PINETOWN FROM FREDVILLE TURN LEFT INTO P245, LEFT INTO N3, LEFT INTO M13, PASS EM KLOOF DROPPING PASSENGERS PASS FIELDS HILL LEFT INTO ANDERSON ROAD INTO ANDERSON ROAD TAXI RANK AND RET FREDVILLE IN REVERSE.	BERTON GILLITS, MAYTIME STORES, OLD MAIN ROAD, RIGHT INTO

			<b>transport</b> Department: Transport Province of KwaZulu-Natal			GAZETTE LGKZNG29-2018- OCT REGION: ALL
1)	Appli	ication N	lumber: APP0104825	2)	Gazette Number: LGP	KZNG29-2018-OCT
3)	ID NO	<b>D.</b> 58011 ciation:	H SITHOLE 75846084 PINETOWN TAXI OWNERS ASSOC.( HILL	4)	Applicant Address: P O BOX 60 BOTHOS HILL KWAZULU NATAL 3660	
5)			nce Holder: NOT APPLICABLE PPLICABLE	6)	Existing Licence Hole NOT APPLICABLE	der Address:
7)	Туре	of appli	cation: NEW OPERATING LICENCE	8)	Operating Licence N	umber: NOTAVAILABLE
9)	Vehic	cle Type	: MINIBUS	10)	1 X 0 (SEATED) + 0 (S	STANDING)
11)	Regi	on: DUR	BAN WEST			
12.1	PI	INETOW	N TO DURBAN.			
	IN RY BI IN CUS S RI 1. FF TU US AI AI BI	ITO CRC OAD, EN ECOMES ITO WAF OMMER TREET, I ETURN. 1. FROM REEWAY O ROSSI NDERWA TREET, I LTERNA .2. FROM ETWEEN	K ROAD TAXI RANK IN PINETOWN, LEFT IN MPTON STREET, LEFT INTO UNDERWOOI ITABENI ROAD AND CARVELL ROAD TO M. S SARNIA ROAD INTO UMBILO (R102), RIGH WICK AVENUE, RIGHT INTO ALICE STREE CIAL ROAD. LEFT INTO ALIWAL STREET, L LEFT INTO MARKET ROAD AND PROCEED I RANK 95 IN MARKET ROAD AND PROCEED SURGH TAXI RANK 95 AND RETURN ALON DOD ROAD, LEFT INTO OLD MAIN ROAD, L LEFT INTO LINK ROAD AND PROCEED TO TIVE.	D ROA AIN RO HT INT ET, RIC EFT IN TO RA IOORE N SWAF EFT II THE L E SAM EED L	AD ALONG BARTLETT I DAD (M5) AND PROCE O BEREA ROAD, INTO O BEREA ROAD, INTO O RDNANCE ROAD ANK 95 ON MARKET R E ROAD, RIGHT INTO (I LES DRIVE), RIGHT IN RNIA ROAD (M5) WHIC NTO MOODIE STREET INK ROAD TAXI RANK E ROUTE AS IN 1.1 UF EFT INTO AND ALONG	ROAD, STAPPLETON ED ALONG M5 WHICH D LANCERS ROAD, LEFT VAY, LEFT INTO D, INTO LEOPOLD OAD. M4) SOUTHERN TO SARNIA ROAD (M5) H BECOMES MAIN ROAD, , RIGHT INTO HILL IN PINETOWN. P TO THE INTERSECTION 5 STELLA ROAD UNTIL ITS
12.2			N TO DURBAN MARKET.			• • • • •
	5. Di LE UI RI AI	1. FROM OAD (M3 URBAN I EFT OFF UTCH R( P PASSE ETURN LONG M	I HILL STREET TAXI RANK, INTO HILL STRE 31) AN PROCEED TO JOIN INTO M13 AND F PROCEED LEFT TO BRICK FIELD ROAD TO THE N3 AT TOLLGATE TO DROP OFF ONL DAD, TURN RIGHT INTO MARKET ROAD AN ENGERS. TO N3 AND PROCEED ALONG BEREA ROA 13 INTO OLD MAIN ROAD (M31)AND TURN TO THE RANK IN HILL STREET.	PROCE DRO Y. RE ND PR D SOL	EED TO JOIN N3 TO DU P OFF ONLY AND RET TURN ONTO N3 AND F OCEED TO RANK 122 JTH TO JAN SMUTS HI	JRBAN. UPON ENTERING URN INTO N3 AND TURN PROCEED TO OLD TO DROP OFF AND PICK GHWAY AND PROCEED
	AI	LTERNA	TIVE 1.			
	R R	oad (M3 oad No	I PINETOWN TAXI RANK, INTO HILL STREE 81) AND PROCEED ALONG (M31 TO M13 BE RTH AND PROCEED TO OLD DUTCH ROAL ALONG THE SAME ROUTE IN REVERSE.	ECOM	ING JAN SMUTS HIGH	WAY, LEFT INTO BEREA



transport

Department: Transport Province of KwaZulu-Natal



12.3 PINETOWN TO MPUMALANGA T/SHIP.

1.1. FROM PINETOWN HILL STREET TAXI RANK TURN RIGHT HILL STREET THEN JOINING ANDERSON ROAD - TURN LEFT AT THE ROBOT INTO OLD MAIN RD, RIGHT INTO M13 PROCEED TO KLOOF TAXI STOP-DROPPING –TO GILLITS TAXI STOP DROPPING AND PICKING UP PASSENGERS- TO EMBERTON TAXI STOP DROPPING AND PICKING UP PASSENGERS -TO POLO PONY TAXI STOP DROPPING AND PICKING UP PASSENGERS JOIN N3-TO CLIFFDALE TAXI STOP DROPPING AND PICKING UP PASSENGERS –ON THE N3 AT THE HAMMARSDALE INTERCHANGE TURN LEFT INTO P385 PASS WALLERS GARAGE TAXI STOP DROPPING AND PICKING UP PASSENGERS-HAMMARSDALE (WEBBER) TAXI STOP DROPPING AND PICKING UP PASSENGERS-CROSS THE BRIDGE TOWARDS MPUMALANGA T/SHIP TURN LEFT TO UNIT 6(H) TAXI STOP DROPPING AND PICKING UP PASSENGERS-TO UNIT 3 (C) TAXI STOP DROPPING AND PÌCЌING UP PASSENGERS UNIT 4(D) TAXI STOP DROPPING AND PICKIŇĠ UP PASSENGERS-UNIT 1 (A), BACK TO MPUMALANGA TAXI RÀNK DROPPING AND PICKING UP PASSENGERS AND RETURN TO PINETOWN TAXI RANK ALONG THE SAME ROUTE. NB : ROUTE TO BE OPERATED STRICTLY IN ACCORDANCE WITH AGREEMENT WITH MPUMALANGA TAXI ASSOCIATION – LIMITED TO 37 VEHICLES PER DAY. 1.2 PINETOWN TAXI RANK TO HAMMARSDALE INDUSTRIAL AREA. FROM PINETOWN HILL STREET TAXI RANK, RIGHT HILL STREET THEN JOINING ANDERSON ROAD TURN LEFT INTO OLD MAIN RD PROCEED AND TURN RIGHT INTO M13 PASS KLOOF, DROOPING AND PICKING UP PASSENGERS, TO MAYTIME, DROPPING AND PICKING UP PASSENGERS, TO GILLITS DROPPING AND PICKING UP PASSENGERS, TO EMBERTON DROPPING AND PICKING UP PASSENGERS, TO POLO PONY DROPPING AND PICKING UP PASSENGERS- JOINING N3 CLIFFDALE TAXI STOP DROPPING AND PICKING UP PASSENGERS, AND RETURN TO N3 AND PROCEED TO HAMMARSDALE INTERCHANGE, LEFT INTO P385 DROPPING AND PICKING UP PASSENGERS, TO WALLERS GARAGE, DROPPING AND PICKING UP PASSENGERS, TURN LEFT TOWARDS HAMMARSDALE INDUSTRIAL AREA, DROPPING AND PICKING UP PASSENGERS, TURN RIGHT TO WARDS HAMMARSDALE INDUSTRIAL ARE/ DROPPING AND PICKING UP PASSENGERS, TURN RIGHT TO HAMMARSDALE SHOPPING CENTRE DROPPING AND PICKING UP PASSENGERS, TURN RIGHT TO UMLABA VILLAGE, DROPPING AND PICKING UP PASSENGERS, RETURN BACK TO PINETOWN ALONG THE SAME ROUTE DROPPING AND PICKING UP PASSENGERS AND RETURN ALONG THE SAME ROUTE IN REVERSE. NB : ROUTE TO BE OPERATED STRICTLY IN ACCORDANCE WITH AGREEMENT WITH MPUMALANGA TAXI ASSOCIATION - LIMITED TO 37 VEHICLES PER DAY. 12.4 4. PINETOWN TO SPRINGFIELD PARK. FROM HILL STREET TAXI RANK INTO HILL STREET, INTO ANDERSON ROAD, RIGHT INTO OLD MAIN ROAD (M31) LEFT INTO ST. JOHNS AVENUE (M19), PROCEED ALONG M19 TO THE INTERSECTION WITH N2. TURNS LEFT SERVICE ROAD, RIGHT INANDA ROAD (M21) AND PROCEED TO SPRINGFIELD INDUSTRIAL PARK ALONG PALMFIELD ROAD (PICK UP AND DROP OFF) AND RETURN ALONG THE SAME ROUTE TO PINETOWN IN REVERSE. NB: NO RANKING IS PERMITTED IN SPRINGFIELD AND PASSENGERS MAY ONLY BE PICKED UP AND OR SET AT DESIGNATED TAXI STOPS. PINETOWN TO WESTWOOD MALL VIA WESTVILLE NORTH. 12.5 FROM PINETOWN HILL STREET NO 580 RIGHT INTO ANDERSON ROAD RIGHT INTO OLD MAIN ROAD, PROCEED TO COWIES HILL JOIN M13, PICK UP AND DROP OFF ALONG THE ROUTE E.G. WESTVILLE CENTRE AND RETURN LEFT INTO UNIVERSITY ROAD / ESSEX TERRANCE INTO WESTWOOD MALL RANK AND RETURN. 12.6 PINETOWN TO UNIVERSITY OF KWAZULU NATAL VIA WESTVILLE NORTH. FROM HILL STREET TAXI RANK, RIGHT INTO ANDERSON, RIGHT INTO OLD MAIN ROAD, PROCEED TO COWIES HILL AND JOIN M13. DROP AND PICK UP PASSENGERS AT WESTVILLE CENTRE AND PROCEED STRAIGHT TO UNIVERSITY WESTVILLE CAMPUS AND RETURN USING THE SAME ROUTE. CONDITIONS NO DROPPING OR PICKING UP OF PASSENGERS OUTSIDE WESTWOOD MALL (UNIVERSITY ROAD/ESSEX TERRACE) ON RETURN TRIP. FROM PINETOWN HILL STREET TAXI RANK TURN RIGHT INTO HILL STREET, JOINING ANDERSON 12.7 ROAD, RIGHT INTO OLD MAIN ROAD PICKING UP PASSENGERS, TURN LEFT AT ST. JOHNS AVENUE (M19), TURN LEFT INTO N2, INTO THE M41 OFF-RAMP INTO PHOENIX HIGHWAY AND PROCEED TO HILL STREET TAXI RANK IN REVERSE.

		<b>transport</b> Department: Transport <b>Province of KwaZulu-Nata</b>	d	GAZETTE LGKZNG29-2018- OCT REGION: ALL
12.8	PINETOV	VN TO ISIPINGO		
	GRIMSBY M30/SOU ROAD, LE ROAD, RI PARDY R INTO N2 / ROAD, LE FRAME T, DROPPIN STANFIEL	7 ROAD, PASS CLAIRWOOD TH COAST ROAD, LEFT INT EFT INTO R102 DROPPING GHT INTO OLD MAIN ROAD OAD. RETURN TRIP: RETU AND TAKE LEFT TO N3 TAK EFT M31/OLD MAIN ROAD, T AXI STOP, TURN LEFT TAK IG PASSENGERS –TURN R LD LANE, RIGHT HILL STRE		ENGERS-TAKE RIGHT INTO O OLD SOUTH COAST D, LEFT ALONG JEFFELS DD MAIN ROAD AND T INTO R102 AND LEFT D, RIGHT M5/ STAPLETON PPING PASSENGERS AT CROMPTON STREET
12.9	PINETOW	IN TO WESTMEAD INDUST	RIAL AREA.	
	ROAD RIC PROCEEL PASSENC	GHT TO GILLITS ROAD PRO D TO MOTALA FARM WHICI GERS DOWN TO ALEXANDE	REET TAXI RANK RIGHT TO ANDERSON I DEEEDING AND SETTING DOWN PASSEN H IS SITUATED ALONG FACTORIES PICK U ER ROAD TO EDGEWOOD COLLEGE RETU O STANFIELD LANE TO PINETOWN HILLS	GERS ON THE INDUSTRIES JP AND SET DOWN JRN TO OLD MAIN ROAD
12.10	3.			
	PINETOW	/N TO WESTVILLE PRISON		
	RIGHT TO RIGHT TO	STAPLETON ROAD, LEFT	(I RANK RIGHT TO ANDERSON ROAD, LEF TO M13, INTO N3, OFF RAMP TO AND TUI VILLE PRISON AND RETURN ON THE SAM	RN RIGHT TO SPINE ROAD,

		<b>transport</b> Department: Transport <b>Province of KwaZulu-Natal</b>		GAZETTE LGKZNG29-2018- OCT REGION: ALL
1)	Application	Number: APP0104826	2)	Gazette Number: LGKZNG29-2018-OCT
3)	Applicant: T ID NO. 5410 <sup>-</sup> Association		4)	Applicant Address: P O BOX 1163 NEW GERMANY KWA ZULU NATAL 3610
5)		ence Holder: NOT APPLICABLE APPLICABLE	6)	Existing Licence Holder Address: NOT APPLICABLE
7)	Type of app	lication: NEW OPERATING LICENCE	8)	<b>Operating Licence Number:</b> NOTAVAILABLE
9)	Vehicle Type	e: MINIBUS	10)	1 X 12 (SEATED) + 0 (STANDING)
11)	Region: DUF	RBAN WEST		
12.1	INTO SM STREET, TEACHEI AND BER PICK UP INTO KEI CIRCLE, MUSGRA OFF. THE ONLY DR	ITH STREET, PICK UP AND DROP OFF ALON PICK UP ALL COMMUTERS INTENDED TO B RS CENTRE, DURBAN RAILWAY STATION, O REA AREAS. THEN PROCEED INTO ALBERT AND DROP OFF AT DURBAN RAILWAY STA NT ROAD, PICK UP DROP AT GAME CITY PF PROCEED INTO FLORIDA ROAD. PICK UP A VE CENTRE, PROCEED AND TURN LEFT IN EN PROCEED AT BEREA CENTRE AND ALOI COPPING OFF, TURN LEFT INTO ALIWAL ST	NG SM BE CC SAME STRE STRE TION, ROCEE ND DI TO (N NG BE REET	CITY AND ALL THE WAY TO MORNINGSIDE ET PROCEED INTO (R102) UMNGENI ROAD, PICK UP AND DROP OFF, THEN TURN LEFT ED INTO FIRST AVENUE, THEN MITCHELL ROP OFF EN-ROUTE, THEN TURN LEFT INTO 113) BEREA ROAD NORTH PICK UP AND DROP REA ROAD. PROCEED INTO WEST STREET THEN LEFT INTO PINE STREET TAXI RANK 115.
12.2	STREET, NORTH C UP OF P/ RIGHT IN INTO WA	LEFT INTO ALBERT STREET INTO UMGENI COAST ROAD, RIGHT INTO OLD NORTH CO/ ASSENGERS AND RETURN ALONG NORTH ITO QUEEN STREET, RIGHT INTO RUSSELL	ROAL AST R COAS STRE T, RIC	OAD TO RED HILL POST OFFICE, NO PICKING T ROAD, UMGENI ROAD, SOLDIERS WAY, EET, LEFT INTO LEOPOLD STREET, RIGHT GHT INTO MARKET ROAD, LEFT INTO WEST
12.3	HILLCRE	ST TO PINETOWN.		
	TURN LE	LLCREST TAXI RANK LEFT INANDA ROAD, I FT TO OLD MAIN ROAD AND THEN TURN R XI RANK AND RETURN TO HILLCREST TAX	IGHT <sup>·</sup>	TO ANDERSON ROAD AND INTO ANDERSON
12.4	MOLWEI	NI TO DURBAN AND RETURN		
	INTO M13 BEREA R UNIVERS		AND I RN RIG	
	RETURN	I.		
	STREET, RETURN	LEFT INTO RUSSEL STREET AND PROCEE TO MOLWENI TAXI RANK ALONG THE SAM	D DIR E ROI	
12.5		R SERVICE FROM MOLWENI TAXI RANK TO UP OR SETTING OF PASSENGERS AT EN F		T WITHIN THE PROVINCE OF KZN ONLY,NO
12.6	MOLWEI	NI TO HILLCREST.		
	PROCEE	DLWENI TAXI RANK TURN RIGHT TO INAND D TO A TAXI STOP NEAR BUS TOYOTA ANI ST TAXI RANK AND RETURN TO MOLWENI	D THE	

		<b>transport</b> Department: Transport <b>Province of KwaZulu-Natal</b>		GAZETTE LGKZNG29-2018- OCT REGION: ALL
12.7	MOLWEN	I TO KLOOF		
	RIGHT IN KLOOF FA	O BRIDLE ROAD AND PROCEED	O INANDA ROAD AND TURN LEFT T PAST KRANSKLOOF NATURE RESE TURN RIGHT INTO OLD MAIN ROAD	RVE PROCEED ON
12.8	MOLWEN	I TO WATERFALL.		
	TURN RIG	HT TO ROCK ROAD AND THEN T	TO INANDA ROAD AND TURN LEFT <sup>-</sup> JRN RIGHT INTO INANDA ROAD ANI O MOLWENI TAXI RANK ALONG THI	D DRIVE INTO
12.9	WYEBAN	TO DURBAN AND RETURN.		
	SANDER I LEFT INT( DURBAN,I ROAD,RIG RANK AT RETURN / STREET A	ROAD,TURN LEFT INTO CONVEN OLD MAIN ROAD,TURN RIGHT II .EFT INTO BEREA ROAD NORTH, HT INTO UNIVERSITY AVENUE,R WILLS ROAD TAXI RANK. ALONG WARWICK AVENUE/MARK ND PROCEED DIRECTLY INTO W	WYBANK ROAD, TURN LEFT INTO GI 'RY AVENUE, TURN RIGHT INTO SHE NTO STAPLETON ROAD, LEFT INTO I PROCEED TO JOIN OLD DUTCH RO IGHT INTO LANCERS LANE, RIGHT IN ET ROAD, LEFT INTO WEST STREET ESTERN FREEWAY (N3)AND RETUR	EPSTONE ROAD,TURN M13 JOIN N3 TOWARDS AD,RIGHT INTO MARKET NTO WILLS ROAD AND ,LEFT INTO RUSSEL
12.10		NG THE SAME ROUTE IN THE OP K TO NEW GERMANY - PINETOW		
	FROM WY TURN RIG ROAD, TH SHEPSTO INTO ESC RIGHT INT OPPENHE BEVISS R HENWOO STREET, I RIGHT INT ON MOOE ANDERSC	EBANK TAXI RANK TURN LEFT T HT INTO HILLTOP ROAD, TURN F EN CROSS INTO SANDER ROAD NE ROAD, RIGHT INTO BLASE RO OM ROAD, LEFT VALLEY VIEW RO O OTTO VOLEK ROAD, THEN PR O ESCOM ROAD, LEFT INTO SUF IMER STREET, LEFT INTO DEVOI DAD, LEFT INTO CHERRY ROAD, D ROAD TO REJOIN CHERRY ROAD, D ROAD TO REJOIN CHERRY ROAD, NGHT INTO HALIFAX ROAD TO R O SCOTT ROAD, LEFT INTO MAN IE STREET, RIGHT INTO HILL STF N ROAD TAXI RANK AND RETUR	D HILLTOP ROAD, AND TURN LEFT I IGHT INTO WYEBANK ROAD, AND T AND TURN LEFT INTO CONVENTRY DAD AND TURN RIGHT INTO CHELSE DAD, RIGHT INTO LENNER ROAD, LE DCEED ON STAPLETON ROAD, RIGI FERT STREET, RIGHT INTO MASON N ROAD RIGHT INTO OPPENHEIMER LEFT INTO HENWOOD ROAD AND T AD, LEFT INTO CHERRY ROAD, LEFT EJOIN CROMPTON STREET ALONG ORS ROAD, LEFT INTO GLENUGIE F REET THEN JOIN ANDERSON ROAD N TO WYBANK ALONG THE SAME R	URN LEFT INTO GLAMIS AVENUE AND LEFT INTO A AVENUE AND LEFT EFT INTO FALCON ROAD, TINTO OLD MAIN ROAD, STREET, RIGHT INTO URN AROUND ON TINTO CROMPTON CROMPTON STREET, ROAD, THEN PROCEED AND RANK AT
12.11	9 WYEBAI	IK AND WESTMEAD AND RETURI	١	
	TURN BAG ROAD, TU HILLCLIMI ROUTE AI KYLAMI R INTO ALB CROSS IN	CK BY THE SAME ROAD AND TUR RN LEFT INTO M13 AND RIGHT IN B ROAD INTO GOODWOOD ROAD ID TURN RIGHT INTO HILLCLIMB DAD, TURN LEFT INTO CIRCUIT F ERT ROAD, TURN LEFT INTO WES	NTO FANNIN ROAD, PROCEED TO UN N RIGHT INTO WYEBANK ROAD, PR ITO RICHMOND ROAD, TURN RIGHT , PROCEED TO P.M.C. GROUP AND ROAD, TURN LEFT INTO SUKUZA RU COAD AND TURN LEFT INTO MALCO STMEAD ROAD AND TURN LEFT INTO RIGHT INTO ANDERSON ROAD INTO THE SAME ROUTE.	OCEED TO PIONEER TO TRAFFORD ROAD, RETURN BY THE SAME OAD, TURN RIGHT INTO LM ROAD, TURN RIGHT O RICHMOND ROAD,

		transport		GAZETTE
		Department: Transport		LGKZNG29-2018- OCT
- Constant	LINE SUINE	Province of KwaZulu-Natal		REGION: ALL
12.12	WYEBAN	K TO PINETOWN AND RETU	RN	
	AVENUE ALOE AVI ALOE AVI WYEBANI INTO UMU WYBANK CRESCEN BOHMER GLENUGI	AND TURN LEFT INTO DAIS ENUE AND LEFT INTO CHEF & ROAD AND TURN RIGHT II JNGA ROAD,LEFT UMUNGA ROAD THEN TURN LEFT IN IT AND RIGHT INTO GLAMIS ROAD CROSS INTO HIGH S E ROAD AND TURN RIGHT I	N LEFT TO CIRCLE DRIVE, PROCEED AN Y LANE AND TURN RIGHT INTO ALMOND RY ROAD, AND TURN RIGHT INTO CIRC NTO THUTHUKA DRIVE AND LEFT INTO V ROAD RIGHT MDONI CRESCENT, LEFT TO GLAMIS ROAD AND TURN RIGHT INTO S ROAD THEN TURN RIGHT INTO BOSSE TREET, TURN RIGHT INTO CAMPBELL RO NTO KINGS ROAD AND LEFT INTO ANDE ETURN BY THE SAME ROUTE TO WYBA	AVENUE AND RIGHT INTO LE DRIVE AND RIGHT INTO WYEBANK ROAD, RIGHT UMUNGA ROAD, RIGHT O GORDON PIRRIE STREET AND RIGHT INTO DAD WHICH BECOMES ERSON ROAD INTO
	CRESCEN THUTHUM BOSSE S MANORS CRESCEN AND LEF	IT AND TURN LEFT INTO UN A DRIVE AND LEFT INTO W TREET,RIGHT INTO BOHME ROAD AND RIGHT INTO DO IT AND RIGHT INTO FERNLI INTO MANORS ROAD,TUR	I LEFT INTO UMUNGA ROAD, THEN TURN MUNGA ROAD AND LEFT INTO WYBANK YBANK ROAD, THEN LEFT INTO GLAMIS R ROAD THEN CROSS INTO HIGH SREET ONE ROAD, LEFT INTO BEARE DRIVE, CR EIGH ROAD LEFT INTO TYRONE SPY, RIG N RIGHT INTO GLENUGIE ROAD AND TU OAD INTO ANDERSON ROAD TAXI RANK K.	ROAD AND RIGHT INTO ROAD,TURN RIGHT INTO T AND RIGHT INTO ROSS TO JOIN FAIRVIEW GHT INTO PADFIELD ROAD RN RIGHT INTO KINGS
	TURN RIG TURN RIG INTO KLC RIGHT IN ROAD AN ROAD,PR MAIN RO/ ROAD AN	GHT INTO ROCK AND TURN GHT INTO KRANTZVIEW RO/ OFLANDS ROAD AND LEFT TO DAN PIENAAR ROAD,LEI D RIGHT INTO IMPANGELE OCEED TO WILLINGDON AV AD,AND TURN LEFT INTO VI	I RIGHT INTO DAHLIA DRIVE,RIGHT INTO RIGHT INTO WYBANK ROAD,RIGHT INTO AD AND TURN LEFT INTO EDWIN SWALE INTO BUCKINGHAM ROAD AND LEFT IN T INTO DOUGLAS ROAD AND TURN LEF ROAD,TURN LEFT INTO ABELIA ROAD A /ENUE TURN RIGHT INTO PIONEER ROA LLAGE ROAD LEFT INTO M13 AND TURN ROAD INTO ANDERSON TAXI RANK AND	D MARIEVALE DRIVE AND S ROAD AND PROCEED TO EMOLWENI ROAD AND FT INTO KLOOF FALLS ND RIGHT INTO CHURCH ID,PROCEED INTO OLD I LEFT INTO OLD MAIN
12.13	3. MOLWE	ENI TO WESTMEAD.		
	TO M13 T LEFT ALE	URN RIGHT TO RICHMOND XANDER ROAD AND RETUR	IGHT TO INANDA RD. TURN LEFT OLD M. ROAD LEFT TO TRAFFORD ROAD LEFT RN BY THE SAME ROUTE.	
12.14	1. MOLWE	ENI TO PINETOWN.		
	HILLCRES	ST THEN TURN LEFT TO OL I ROAD AND TURN RIGHT T	IGHT TO INANDA ROAD AND PROCEED F D MAIN ROAD AND LEFT TO M13 PROCE O ANDERSON RD. INTO ANDERSON RD.	ED AND TURN LEFT INTO
12.15	2. MOLWE	ENI TO NEW GERMANY.		
	TURN LEI RD. AND	T TO M13 AND TURN LEFT	IGHT TO INANDA ROAD PROCEED TURN TO OLD MAIN ROAD IN PINETOWN AND I'H ROAD AND TURN LEFT TO CROMPTC ANY AND TURN AROUND AND RETURN E	TURN LEFT TO GLENUGIE

		<b>transport</b> Department: Transport Province of KwaZulu-Natal			GAZETTE LGKZNG29-2018- OCT REGION: ALL
1)	Application I	Number: APP0104828	2)	Gazette Number: LG	KZNG29-2018-OCT
3)	ID NO. 68102	S SHANGASE 275342083 MOLWENI WYEBANK TAXI ASSOCIATION	4)	Applicant Address: 50 BERENDENE FLA 6 UNION LANE PINETOWN 3610	Т
5)	Existing Lice ID NO. NOT /	ence Holder: NOT APPLICABLE APPLICABLE	6)	Existing Licence Hol NOT APPLICABLE	der Address:
7)	Type of appl	ication: NEW OPERATING LICENCE	8)	Operating Licence N	umber: NOTAVAILABLE
9)	Vehicle Type	: MINIBUS	10)	1 X 15 (SEATED) + 0	(STANDING)
11)	Region: DUF	RBAN WEST			
12.1	INTO SMI STREET, TEACHEF AND BER PICK UP / INTO KEN CIRCLE, F MUSGRA OFF. THE ONLY DR	PROVED TAXI RANK IN PINE STREET (RAN TH STREET, PICK UP AND DROP OFF ALON PICK UP ALL COMMUTERS INTENDED TO B RS CENTRE, DURBAN RAILWAY STATION, O EA AREAS. THEN PROCEED INTO ALBERT AND DROP OFF AT DURBAN RAILWAY STAT IT ROAD, PICK UP DROP AT GAME CITY PR PROCEED INTO FLORIDA ROAD. PICK UP A VE CENTRE, PROCEED AND TURN LEFT IN IN PROCEED AT BEREA CENTRE AND ALOI OPPING OFF, TURN LEFT INTO ALIWAL STI	NG SM BE CC SAME STRE TION, ROCEE ND D TO (M NG BE REET	ÁITH STREET, THEN T DNVEYED TO KWAMAS CITY AND ALL THE W ET PROCEED INTO (F PICK UP AND DROP ( ED INTO FIRST AVENU ROP OFF EN-ROUTE, 113) BEREA ROAD NO EREA ROAD. PROCEE THEN LEFT INTO PINI	URN RIGHT INTO FIELD SHU TAXI RANK, AY TO MORNINGSIDE 2102) UMNGENI ROAD, DFF, THEN TURN LEFT JE, THEN MITCHELL THEN TURN LEFT INTO RTH PICK UP AND DROP D INTO WEST STREET E STREET TAXI RANK 115.
12.2	STREET, NORTH C UP OF PA RIGHT IN INTO WAI	IEATRE LANE, RANK NO. 82 WEST STREET LEFT INTO ALBERT STREET INTO UMGENI COAST ROAD, RIGHT INTO OLD NORTH CO/ ASSENGERS AND RETURN ALONG NORTH TO QUEEN STREET, RIGHT INTO RUSSELL RWICK AVENUE, RIGHT INTO ALICE STREE LEFT INTO BROOK STREET, RIGHT INTO T	ROAI AST R COAS STRE T, RIC	D, NO PICKING UP OF OAD TO RED HILL PO T ROAD, UMGENI RO EET, LEFT INTO LEOP GHT INTO MARKET RC	PASSENGERS, INTO ST OFFICE, NO PICKING AD, SOLDIERS WAY, OLD STREET, RIGHT DAD, LEFT INTO WEST
12.3	HILLCRES	ST TO PINETOWN.			
	TURN LEI	LCREST TAXI RANK LEFT INANDA ROAD, I FT TO OLD MAIN ROAD AND THEN TURN R XI RANK AND RETURN TO HILLCREST TAX	IGHT	TO ANDERSON ROAD	
12.4	MOLWEN	NI TO DURBAN AND RETURN			
	INTO M13 BEREA R UNIVERS	DLWENI TAXI RANK TURN RIGHT TO INAND 3 AND LEFT INTO N3 AT PARADISE VALLEY OAD NORTH, INTO OLD DUTCH ROAD, TUR ITY AVENUE, RIGHT TO LANCERS ROAD, R ED TAXI RANK.	AND RN RIC	PROCEED INTO DURE GHT INTO MARKET RC	BAN, TURN LEFT INTO DAD, RIGHT INTO
	RETURN				
	STREET, RETURN	ILLS ROAD TAXI RANK, RIGHT INTO WARV LEFT INTO RUSSEL STREET AND PROCEE TO MOLWENI TAXI RANK ALONG THE SAM	D DIR E ROI	ECTLY TO THE WEST	ERN FREEWAY (N3) AND E DIRECTION
12.5		R SERVICE FROM MOLWENI TAXI RANK TO UP OR SETTING OF PASSENGERS AT EN F			NCE OF KZN ONLY,NO
12.6		NI TO HILLCREST.			
	PROCEEI	DLWENI TAXI RANK TURN RIGHT TO INAND D TO A TAXI STOP NEAR BUS TOYOTA ANI ST TAXI RANK AND RETURN TO MOLWENI	D THE	N TURN BACK AT ASH	LD MAIN ROAD (R103) HLEY DRIVE TO

		transport		GAZETTE
Gr.		Department:		LGKZNG29-2018-
	NUME SAUG	Transport <b>Province of KwaZulu-Natal</b>		OCT REGION: ALL
12.7		NI TO KLOOF		
	RIGHT IN KLOOF F	TO BRIDLE ROAD AND PROC	GHT TO INANDA ROAD AND TURN LE CEED PAST KRANSKLOOF NATURE F COAD TURN RIGHT INTO OLD MAIN R	RESERVE PROCEED ON
12.8	MOLWEN	II TO WATERFALL.		
	TURN RIG	GHT TO ROCK ROAD AND TH	IGHT TO INANDA ROAD AND TURN LI IEN TURN RIGHT INTO INANDA ROAE ACK TO MOLWENI TAXI RANK ALONG	D AND DRIVE INTO
12.9	WYEBAN	K TO DURBAN AND RETURN	•	
	SANDER LEFT INT DURBAN ROAD,RIG RANK AT	ROAD, TURN LEFT INTO CON O OLD MAIN ROAD, TURN RIG LEFT INTO BEREA ROAD NO GHT INTO UNIVERSITY AVEN WILLS ROAD TAXI RANK.	D BY WYBANK ROAD, TURN LEFT INT IVENTRY AVENUE, TURN RIGHT INTO GHT INTO STAPLETON ROAD, LEFT IN RTH, PROCEED TO JOIN OLD DUTCI IUE, RIGHT INTO LANCERS LANE, RIG MARKET ROAD, LEFT INTO WEST STF	) SHEPSTONE ROAD, TURN NTO M13 JOIN N3 TOWARDS H ROAD, RIGHT INTO MARKET HT INTO WILLS ROAD AND
	STREET		TO WESTERN FREEWAY (N3)AND RE	
12.10		IK TO NEW GERMANY - PINE		
	TURN RIG ROAD, TH SHEPSTO INTO ESO RIGHT IN RIGHT IN OPPENHI BEVISS F HENWOO STREET, RIGHT IN ON MOOI ANDERSO	GHT INTO HILLTOP ROAD, TU HEN CROSS INTO SANDER R DNE ROAD, RIGHT INTO BLAC COM ROAD, LEFT VALLEY VII TO OTTO VOLEK ROAD, THE TO ESCOM ROAD, LEFT INTO EIMER STREET, LEFT INTO D COAD, LEFT INTO CHERRY R DD ROAD TO REJOIN CHERR RIGHT INTO HALIFAX ROAD TO SCOTT ROAD, LEFT INTO DIE STREET, RIGHT INTO HIL DN ROAD TAXI RANK AND RI	EFT TO HILLTOP ROAD, AND TURN LI JRN RIGHT INTO WYEBANK ROAD, A OAD AND TURN LEFT INTO CONVEN SE ROAD AND TURN RIGHT INTO CH EW ROAD, RIGHT INTO LENNER ROA O SUFFERT STREET, RIGHT INTO MA DEVON ROAD RIGHT INTO OPPENHE OAD, LEFT INTO HENWOOD ROAD A Y ROAD, LEFT INTO HENWOOD ROAD A Y ROAD, LEFT INTO CHERRY ROAD, TO REJOIN CROMPTON STREET ALC MANORS ROAD, LEFT INTO GLENU L STREET THEN JOIN ANDERSON R ETURN TO WYBANK ALONG THE SAM	ND TURN LEFT INTO GLAMIS ITRY AVENUE AND LEFT INTO ELSEA AVENUE AND LEFT D, LEFT INTO FALCON ROAD, RIGHT INTO OLD MAIN ROAD, ASON STREET, RIGHT INTO IMER STREET, RIGHT INTO ND TURN AROUND ON LEFT INTO CROMPTON ONG CROMPTON STREET, GIE ROAD, THEN PROCEED OAD AND RANK AT
12.11	9 WYEBA	NK AND WESTMEAD AND RE	TURN	
	TURN BA ROAD, TU HILLCLIM ROUTE A KYLAMI F INTO ALE CROSS II	CK BY THE SAME ROAD AND JRN LEFT INTO M13 AND RIG B ROAD INTO GOODWOOD ND TURN RIGHT INTO HILLC ROAD, TURN LEFT INTO CIRC ERT ROAD, TURN LEFT INTO	GHT INTO FANNIN ROAD, PROCEED TURN RIGHT INTO WYEBANK ROAD HT INTO RICHMOND ROAD, TURN R ROAD, PROCEED TO P.M.C. GROUP LIMB ROAD, TURN LEFT INTO SUKUZ UIT ROAD AND TURN LEFT INTO MA WESTMEAD ROAD AND TURN LEFT JRN RIGHT INTO ANDERSON ROAD I ONG THE SAME ROUTE.	D, PROCEED TO PIONEER IGHT TO TRAFFORD ROAD, AND RETURN BY THE SAME ZA ROAD, TURN RIGHT INTO ILCOLM ROAD, TURN RIGHT I INTO RICHMOND ROAD,

		trananart		0 A 7 E T T E
2 Contraction		transport Department:		GAZETTE
		Transport Province of KwaZulu-Natal		OCT
12.12		K TO PINETOWN AND RETURN	1	REGION: ALL
12.12				
	AVENUE ALOE AVI WYEBAN INTO UMI WYBANK CRESCEI BOHMER GLENUGI	AND TURN LEFT INTO DAISY I ENUE AND LEFT INTO CHERR' K ROAD AND TURN RIGHT INT JNGA ROAD,LEFT UMUNGA R ROAD THEN TURN LEFT INTC IT AND RIGHT INTO GLAMIS F ROAD CROSS INTO HIGH STF E ROAD AND TURN RIGHT INT	LEFT TO CIRCLE DRIVE, PROCEED ANE AND TURN RIGHT INTO ALMON Y ROAD, AND TURN RIGHT INTO CIR O THUTHUKA DRIVE AND LEFT INTO OAD RIGHT MDONI CRESCENT, LEF GLAMIS ROAD AND TURN RIGHT IN ROAD THEN TURN RIGHT INTO BOSS REET, TURN RIGHT INTO CAMPBELL TO KINGS ROAD AND LEFT INTO ANI TURN BY THE SAME ROUTE TO WYE	ND AVENUE AND RIGHT INTO RCLE DRIVE AND RIGHT INTO D WYEBANK ROAD, RIGHT T UMUNGA ROAD, RIGHT ITO GORDON PIRRIE SE STREET AND RIGHT INTO ROAD WHICH BECOMES DERSON ROAD INTO
	CRESCEI THUTHUH BOSSE S MANORS CRESCEI AND LEF ROAD AN	NT AND TURN LEFT INTO UMU (A DRIVE AND LEFT INTO WYE TREET,RIGHT INTO BOHMER ROAD AND RIGHT INTO DOOI NT AND RIGHT INTO FERNLEIO I INTO MANORS ROAD,TURN	EFT INTO UMUNGA ROAD, THEN TUP NGA ROAD AND LEFT INTO WYBAN BANK ROAD, THEN LEFT INTO GLAMI ROAD THEN CROSS INTO HIGH SRE NE ROAD, LEFT INTO BEARE DRIVE, ( GH ROAD LEFT INTO TYRONE SPY, F RIGHT INTO GLENUGIE ROAD AND T ND INTO ANDERSON ROAD TAXI RAM	K ROAD AND RIGHT INTO IS ROAD, TURN RIGHT INTO ET AND RIGHT INTO CROSS TO JOIN FAIRVIEW RIGHT INTO PADFIELD ROAD FURN RIGHT INTO KINGS
	TURN RIG TURN RIG INTO KLC RIGHT IN ROAD AN ROAD,PR MAIN RO ROAD AN	GHT INTO ROCK AND TURN RI GHT INTO KRANTZVIEW ROAD OFLANDS ROAD AND LEFT IN TO DAN PIENAAR ROAD,LEFT D RIGHT INTO IMPANGELE RO OCEED TO WILLINGDON AVE AD,AND TURN LEFT INTO VILL	IGHT INTO DAHLIA DRIVE, RIGHT IN GHT INTO WYBANK ROAD, RIGHT IN AND TURN LEFT INTO EDWIN SWAI TO BUCKINGHAM ROAD AND LEFT INTO DOUGLAS ROAD AND TURN L DAD, TURN LEFT INTO ABELIA ROAD NUE TURN RIGHT INTO PIONEER RO AGE ROAD LEFT INTO M13 AND TUP DAD INTO ANDERSON TAXI RANK AN	TO MARIEVALE DRIVE AND LES ROAD AND PROCEED INTO EMOLWENI ROAD AND EFT INTO KLOOF FALLS AND RIGHT INTO CHURCH DAD,PROCEED INTO OLD RN LEFT INTO OLD MAIN
12.13	3. MOLWI	ENI TO WESTMEAD.		
	TO M13 T		HT TO INANDA RD. TURN LEFT OLD DAD LEFT TO TRAFFORD ROAD LEF BY THE SAME ROUTE.	
12.14	1. MOLWI	ENI TO PINETOWN.		
	HILLCRE	ST THEN TURN LEFT TO OLD I NROAD AND TURN RIGHT TO	HT TO INANDA ROAD AND PROCEEI MAIN ROAD AND LEFT TO M13 PROC ANDERSON RD. INTO ANDERSON R	CEED AND TURN LEFT INTO
12.15	2. MOLWI	ENI TO NEW GERMANY.		
	TURN LE RD. AND	T TO M13 AND TURN LEFT TO THEN TURN RIGHT TO LAUTH	HT TO INANDA ROAD PROCEED TUP O OLD MAIN ROAD IN PINETOWN AN ROAD AND TURN LEFT TO CROMP Y AND TURN AROUND AND RETURN	ID TURN LEFT TO GLENUGIE TON STREET AND THEN LEFT

		transport			GAZETTE	
- 9		Department: Transport			LGKZNG29-2018-	
-	SAURE SAUR	Province of KwaZulu-Natal			OCT REGION: ALL	
1)	Application I	Number: APP0104832	2)	Gazette Number: LG		
3)	Applicant: Pl		-) 4)	Applicant Address:		
,	ID NO. 58012	250773088	-,	LÖT 4966 WIGGING	ROAD	
	Association: STREET)	PINETOWN TAXI OWNERS ASSOC.( HILL		MAYVILLE DURBAN		
				4091		
5)	Existing Lice ID NO. 59040	ence Holder: FJ NGCOBO 015795089	6)	Existing Licence Hol P.O BOX 13674	lder Address:	
				KWANDENGEZI		
				KWAZULU-NATAL KWA-ZULU NATAL		
				3607		
7)	Type of appl	ication: DECEASED TRANSFER	8)	Operating Licence N	umber: LKNKZN0113480	
9)	Vehicle Type	: NOT AVAILABLE	10)	1 X 15 (SEATED) + 0	(STANDING)	
11)	Region: DUR	RBAN WEST				
12.1	PINETOW	/N TO MPUMALANGA T/SHIP.				
	ROAD - T STOP-DR TAXI STO PICKING PASSENC WALLERS TAXI STO T/SHIP TU TAXI STO UP PASS	M PINETOWN HILL STREET TAXI RANK TUF URN LEFT AT THE ROBOT INTO OLD MAIN OPPING -TO GILLITS TAXI STOP DROPPIN OP DROPPING AND PICKING UP PASSENGE UP PASSENGERS JOIN N3-TO CLIFFDALE GERS -ON THE N3 AT THE HAMMARSDALE GARAGE TAXI STOP DROPPING AND PIC OP DROPPING AND PICKING UP PASSENGE JRN LEFT TO UNIT 6(H) TAXI STOP DROPP OP DROPPING AND PICKING UP PASSENGE ENGERS-UNIT 1 (A), BACK TO MPUMALANG GERS AND RETURN TO PINETOWN TAXI RA	RD, R IG ANI ERS – TAXI S INTEI KING RS-C ING A ERS UI GA TA	CIGHT INTO M13 PROD D PICKING UP PASSE TO POLO PONY TAXI TOP DROPPING AND RCHANGE TURN LEF UP PASSENGERS-HA ROSS THE BRIDGE TO ND PICKING UP PASS NIT 4(D) TAXI STOP DI XI RANK DROPPING A	CEED TO KLOOF TAXI NGERS- TO EMBERTON STOP DROPPING AND PICKING UP I INTO P385 PASS MMARSDALE (WEBBER) OWARDS MPUMALANGA ENGERS-TO UNIT 3 (C) ROPPING AND PICKING AND PICKING UP	
		TE TO BE OPERATED STRICTLY IN ACCOR OCIATION – LIMITED TO 37 VEHICLES PER			WITH MPUMALANGA	
	1.2 PINET	OWN TAXI RANK TO HAMMARSDALE INDU	JSTRI	AL AREA.		
	TURN LEI PICKING DROPPIN TO POLO DROPPIN INTERCH DROPPIN DROPPIN PICKING PICKING	NETOWN HILL STREET TAXI RANK, RIGHT I FT INTO OLD MAIN RD PROCEED AND TUR UP PASSENGERS, TO MAYTIME, DROPPIN IG AND PICKING UP PASSENGERS, TO EMI PONY DROPPING AND PICKING UP PASSE IG AND PICKING UP PASSENGERS, AND RI ANGE, LEFT INTO P385 DROPPING AND PI IG AND PICKING UP PASSENGERS, TURN I IG AND PICKING UP PASSENGERS, TURN I IG AND PICKING UP PASSENGERS, TURN I UP PASSENGERS, RETURN BACK TO PINE UP PASSENGERS AND RETURN ALONG TH TE TO BE OPERATED STRICTLY IN ACCOR	IN RIG G ANE BERT( ENGE! ETURI CKINC LEFT 1 RIGHT RIGHT TOWI HE SAI	HT INTO M13 PASS K D PICKING UP PASSED DN DROPPING AND P RS- JOINING N3 CLIFF N TO N3 AND PROCEE G UP PASSENGERS, T TOWARDS HAMMARS TO HAMMARSDALE S TO UMLABA VILLAGE N ALONG THE SAME F ME ROUTE IN REVERS	LOOF, DROOPING AND NGERS, TO GILLITS ICKING UP PASSENGERS, DALE TAXI STOP ED TO HAMMARSDALE TO WALLERS GARAGE, DALE INDUSTRIAL AREA, SHOPPING CENTRE E, DROPPING AND ROUTE DROPPING AND SE.	
		TAXI ASSOCIATION – LIMITED TO 37 VEHICLES PER DAY.				

	<b>transport</b> Department:         Transport         Province of KwaZulu-Natal		GAZETTE LGKZNG29-2018- OCT REGION: ALL
1)	Application Number: APP0104833	2)	Gazette Number: LGKZNG29-2018-OCT
3)	Applicant: DF NYEMBE ID NO. 6706095319089 Association: CLERMONT AND KWADABEKA TAXI OWNERS ASS.	4)	Applicant Address: 1382 B NEW GERMANY 3610
5)	Existing Licence Holder: MBR LEMBEDE ID NO. 5312265323083	6)	<b>Existing Licence Holder Address:</b> P O BOX 758 CLERNAVILLE KWAZULU-NATAL
			3602
7)	Type of application: NORMAL TRANSFER	8)	Operating Licence Number: LGKZN1503001128
9)	Vehicle Type: MINIBUS	10)	1 X 15 (SEATED) + 0 (STANDING)
, <u> </u>	Region: DURBAN WEST		
12.1	CLERMONT TO DURBAN AND RETURN FROM CLERMONT TAXI RANK TURN RIGHT INTO INTO OTTO VOLEK ROAD JOIN STAPLETON ROAD WAY, TURN RIGHT INTO GREY STREET, TURN LE STREET, TURN LEFT INTO PINE STREET, TURN R LEOPOLD STREET, JOIN MARKET STREET, UNIVE WARWICK AVENUE AND RETURN WITH WARWICK ONTO N3 OFF RAMP AND USE SAME ROUTE TO C	), TURN FT INTO IGHT IN RSITY A AVENU	RIGHT INTO M13 JOIN N3, WESTERN FREE WEST STREET, TURN LEFT INTO ALIWAL TO RUSSELL STREET, TURN LEFT INTO AVENUE TURN RIGHT INTO RANK NO.231 JE, TURN LEFT INTO CANNONGATE ROAD
12.2	<ul> <li>GENERAL CONDITIONS APPLICABLE TO ALL ROU</li> <li>1).PASSENGERS MAY BE PICKED UP AND/OR SET</li> <li>STOPS, WHICH SHALL EXCLUDE BUS STOPS.</li> <li>2) ON THE INBOUND TRIP TO DURBAN, NO PASSE</li> <li>ENTERING THE N3, UNTIL REACHING UNIVERSITY</li> <li>3) ON THE TRIP TO MOLWENI WYEBANK, NO PASSE</li> <li>4) ENTRY OR RANKING ON PRIVATE PROPERTY IS</li> <li>PERMISSION OF THE LANDLORD, A COPY OF WH</li> <li>5) WITHOUT HAVING ENTERED INTO AN AGREEM</li> <li>ROUTE, AS CONTEMPLATED BY SECTION 88(2) O</li> <li>PASSENGERS ON SUCH AGREEMENT MUST BE S</li> <li>6) AT RANKS, WHETHER ON-STREET OR OFF-STF</li> <li>IN THE DEMARCATED AREA MAY OCCUPY THE R.</li> <li>7)RANK PERMITS OR LETTERS OF AUTHORITY MI</li> <li>MUNICIPAL AREAS, IN PARTICULAR MAJOR TOWN</li> <li>PROVINCIAL DESTINATIONS.</li> <li>8) THE ALLOCATION OF ANY ROUTE OR PORTION</li> <li>HAS BEEN APPROVED AND ALLOCATED IN GOOD</li> <li>SHOULD IT TRANSPIRE THAT THE ROUTE OR POID</li> <li>DUE TO IT HAVING BEEN APPROVED BASED ON I</li> <li>THE BOARD OR AS RESULT OF AN ERROR.IN SUC</li> <li>RETURNED TO THE BOARD FOR CORRECTION.</li> <li>9) THE VEHICLE MUST BE COVERED BY MOTOR V</li> <li>LIABILITY INSURANCE.</li> </ul>	T DOWN ENGERS Y AVENU SENGERS NOT F ICH MU: ENT WI F ACT 2 GUPPLIE REET, O ANK. EX UST BE NS AND N OF RO FAITH RTION T NCORR CH INST	MAY BE PICKED UPEN ROUTE FROM JE TAXI RANK NO.231 RS MAY BE SET DOWN UNTIL REACHING M13. PERMITTED WITHOUT THE WRITTEN ST BE SUPPLIED TO THE BOARD. TH OTHER OPERATORS ON A COMMON 000, THE PICKING UP OR SETTING OF D TO THE BOARD. NLY THE TAXIS THAT CAN BE ACCOMADATED (CESS VEHICLES MUST HOLD ELSEWHERE. PRODUCED IN RESPECT OF ALL RANKS IN CITIES AND IN PARTICULAR INTER- UTE IS SUBJECT TO THE CONDITION THAT IT AND THAT SUCH ROUTE WILL BE INVALID THERE OF WILL, OR HAS CAUSED CONFLICT ECT OR FALSE INFORMATION SUPPLIED TO ANCE THE OPERATING LICENCE MUST BE
12.3	KWADABEKA D TO DURBAN AND RETURN FROM KWADABEKA D TAXI RANK, PASSING KWAI TURN RIGHT INTO 3RD AVENUE, JOIN DINKLEMAI ROAD, TURN LEFT TO M13, JOIN N3, WESTERN FF LEFT INTO WEST STREET, TURN LEFT INTO ALIW RIGHT INTO RUSSEL STREET, TURN LEFT INTO ALIW WIVERSITY AVENUE, TURN RIGHT INTO RANK N WARWICK AVENUE, TURN LEFT INTO CANNONGA SAME ROUTE IN THE OPPOSITE DIRECTION AND	N ROAD REE WA AL STRI EOPOLI O. 231 V ATE ROA	, JOIN OTTO VOLEK ROAD, JOIN STAPLETON Y, TURN RIGHT INTO GREY STREET, TURN EET, TURN LEFT INTO PINE STREET, TURN O STREET, TURN RIGHT INTO CITY MARKET, VARWICK AVENUE AND RETURN WITH AD ALONG N3 OFF RAMP AND USING THE

	<b>transport</b> Department:         Transport         Province of KwaZulu-Natal	GAZETTE LGKZNG29-2018- OCT REGION: ALL
12.4	KK HOSTEL TO DURBAN AND RETURN FROM KK TAXI RANK TURN LEFT INTO NORTH ROAD, TURN RI DINKELMAN ROAD JOIN OTTO VOLEK ROAD, JOIN STAPLETON TURN RIGHT INTO WESTERN FREEWAY, TURN RIGHT INTO GF STREET, TURN LEFT INTO AILWAL STREET, TURN LEFT INTO I STREET, TURN LEFT INTO LEOPOLD STREET, TO CITY MARKE INTO RANK NO. 231/ WARWICK AVENUE AND RETURN WITH W CANNONGATE ROAD ALONG N3 OFF RAMP AND USING THE S HOSTEL TAXI RANK.	N ROAD, TURN RIGHT INTO M13 JOIN N3, REY STREET, TURN LEFT INTO WEST PINE STREET, TURN RIGHT INTO RUSSEL ET, UNIVERSITY AVENUE, TURN RIGHT /ARWICK AVENUE TURNING LEFT INTO
12.5	FROM KK RANK TURN LEFT INTO NORTH ROAD, TURN RIGHT ROAD, TURN RIGHT INTO SHEPSTONE ROAD, TURN RIGHT IN INTO UNION LANE, TURN LEFT INTO GLENUGIE ROAD, JOIN M STREET INTO HILL STREET TAXI RANK AND RETURN WITH HIL STREET, JOIN GLENUGIE ROAD, TURN RIGHT INTO LAUTH ST STREET, TURN LEFT INTO SHEPSTONE ROAD, TURN RIGHT IN 1ST AVENUE, TURN LEFT INTO NORTH ROAD, TURN RIGHT IN	TO CROMPTON STREET, TURN RIGHT OODIE STREET, TURN LEFT INTO HILL LL STREET, TURN LEFT INTO MOODIE REET, TURN LEFT INTO CROMPTON ITO DINKELMAN ROAD, TURN RIGHT INTO
12.6	FROM RANK NO. 231 TAKING CANNONGATE ROAD OFF-RAMP UNDERWOOD ROAD TURN INTO CAVERSHAME TURN LEFT IN HILL STREET AND INTO HILL STREET TAXI RANK AND RETURN	TO RAILWAY STREET TURN LEFT INTO
12.7	FROM KWA-DABEKA A TAXI RANK, PASSING KK HOSTEL TURN INTO 3RD AVENUE JOIN DINKELMAN ROAD, JOINING OTTO VC M13, JOIN N3 TURN RIGHT INTO WESTERN FREEWAY, TURN F INTO WEST STREET, TURN LEFT INTO ALIWAL STREET, TURN INTO RUSSEL STREET, TURN LEFT INTO LEOPOLD STREET, T TURN RIGHT INTO RANK NO. 231 WARWICK AVENUE AND RET LEFT INTO CANNONGATE ROAD ALONG N3 OFF RAMP AND US DIRECTION AND PROCEED TO KWA-DABEKA "A" TAXI RANK.	DLEK ROAD, JOIN STAPLETON ROAD, JOIN RIGHT INTO GREY STREET TURN LEFT LEFT INTO PINE STREET, TURN RIGHT O CITY MARKET, UNIVERSITY AVENUE URN WITH WARWICK AVENUE TURN
12.8	CLERMONT TO PINETOWN AND RETURN. 9.A. FROM CLERMONT TAXI RANK TURN RIGHT INTO CLERMO SHEPSTONE ROAD, TURN RIGHT INTO CROMPTON STREET, T LEFT INTO GLENUGIE ROAD JOIN MOODIE STREET, TURN RIG TAXI RANK. RETURN. FROM HILL STREET TURN LEFT INTO MOODIE STREET JOIN G	TURN RIGHT INTO UNION LANE, TURN SHT INTO HILL STREET INTO HILL STREET
12.9	LAUTH STREET, TURN LEFT INTO CROMPTON STREET, TURN POSSELT ROAD JOIN CLERMONT ROAD TURN RIGHT INTO NO CLERMONT TO WESTMEAD	
12.3	FROM CLERMONT TAXI RANK TURN INTO CLERMONT ROAD J ROAD, TURN RIGHT INTO CROMPTON STREET, TURN RIGHT II GLENUGIE ROAD, TURN LEFT INTO OLD MAIN ROAD, JOIN RIC TRAFFORD ROAD JOIN GOODWOOD ROAD, TURN LEFT INTO I TAXI STOP AND RETURN ALONG THE SAME ROUTE TO CLERM FROM CLERMONT TAXI RANK TURN RIGHT INTO CLERMONT F	NTO LAUGHT STREET, TURN LEFT INTO CHMOND ROAD, TURN RIGHT INTO MAHOGANY ROAD A TO A DESIGNATED MONT TAXI RANK. ROAD JOIN POSSELT ROAD JOIN
	SHEPSTONE ROAD, TURN RIGHT INTO CROMPTON STREET, T LEFT INTO GLENUGIE ROAD, TURN RIGHT INTO OLD MAIN RO INTO TRAFFORD ROAD JOIN HILLCLIMB ROAD TO MONZA TO TO CLERMONT TAXI RANK ALONG THE SAME ROUTE.	AD JOIN RICHMOND ROAD, TURN RIGHT A DESIGNATED TAXI STOP AND RETURN
	FROM CLERMONT TAXI RANK TURN RIGHT INTO CLERMONT F ROAD, TURN RIGHT INTO CROMPTON STREET, TURN RIGHT IN GLENUGIE ROAD TURN RIGHT INTO OLD MAIN ROAD JOIN RIC ALEXANDER ROAD, TURN LEFT TO MALCOLM ROAD, TURN RI INTO CLARK ROAD, TURN LEFT INTO ALEXANDER ROAD TO A ALONG THE SAME ROUTE TO CLERMONT TAXI RANK.	NTO LAUTH STREET, TURN LEFT INTO CHMOND ROAD, TURN RIGHT INTO GHT INTO CIRCUIT ROAD, TURN RIGHT



transport Department: GAZETTE

Transport **Province of KwaZulu-Natal**  LGKZNG29-2018-OCT

**REGION: ALL** 

## 12.10 FROM KWADABEKA A TAXI RANK. PASSING KK HOSTEL TURN LEFT INTO NORTH ROAD. TURN LEFT INTO 3RD AVENUE JOINING DINKELMAN ROAD, TURN RIGHT INTO SHEPSTONE ROAD, TURN RIGHT INTO CROMPTON STREET, TURN RIGHT INTO UNION LANE, TURN LEFT INTO GLENUGIE ROAD JOINING MOODIE STREET, TURN LEFT INTO HILL STREET, INTO HILL STREET TAXI RANK AND RETURN WITH HILL STREET, TURN LEFT INTO MOODIE STREET JOIN GLENUGIE ROAD TURN RIGHT INTO LAUTH STREET, TURN LEFT INTO CROMPTON STREET, TURN LEFT INTO SHEPSTONE ROAD TURN RIGHT INTO DINKELMAN ROAD TURN LEFT INTO NORTH ROAD, AND PROCEED TO KWA-DABEKA A TAXI RANK. 12.11 FROM KWA DABEKA, D TAXI RANK, PASSING KWA- DABEKA CLINIC TURN RIGHT INTO NORTH ROAD. TURN RIGHT INTO 3RD AVENUE JOIN DINKELMAN ROAD, TURN RIGHT INTO SHEPSTONE ROAD, TURN RIGHT INTO CROMPTON STREET, TURN RIGHT INTO UNION LANE, TURN LEFT INTO GLENUGIE ROAD JOIN MOODIE STREET, TURN RIGHT INTO HILL STREET, INTO HILL TAXI RANK AND RETURN WITH HILL STREET, TURN LEFT INTO MOODIE STREET JOIN GLENUGIE ROAD, TURN RIGHT INTO LAUTH STREET, TURN LEFT INTO CROMPTON STREET, TURN LEFT INTO SHEPSTONE ROAD, TURN RIGHT INTO DINKELMAN ROAD, TURN LEFT INTO 1ST AVENUE, LEFT INTO NORTH ROAD AND PROCEED TO KWA DABEKA "D" TAXI RANK 12.12 FROM KK TAXI RANK TURN LEFT INTO NORTH ROAD, TURN RIGHT INTO 12TH STREET, JOIN DINKELMAN ROAD, TURN RIGHT INTO SHEPSTONE ROAD, TURN LEFT INTO CROMPTON STREET, TURN RIGHT INTO LAUTH STREET, TURN LEFT INTO GLENUGIE ROAD, TURN RIGHT INTO OLD MAIN ROAD. RICHMOND ROAD, TURN RIGHT INTO TRAFFORD STREET, JOIN GOODWOOD ROAD, TURN LEFT INTO MAHOGANY ROAD TO A DESIGNATED TAXI STOP AND RETURN ALONG THE SAME ROUTE TO KK TAXI RANK. FROM KK TAXI RANK TURN LEFT INTO NORTH ROAD, TURN RIGHT INTO 12TH STREET JOIN DINKELMAN ROAD, TURN RIGHT INTO SHEPSTONE ROAD, TURN RIGHT INTO CROMPTON STREET, TURN RIGHT INTO LAUGHT STREET, TURN LEFT INTO GLENUGIE ROAD, TURN RIGHT INTO OLD MAIN ROAD. RICHMOND ROAD, TURN RIGHT INTO TRAFFORD STREET JOIN HILLCLIMB ROAD, TO MONZA ROAD TO A DESIGNATED TAXI STOP, AND RETURN ALONG THE SAME ROUTE TO KK TAXI RANK. FROM KK TAXI RANK TURN LEFT INTO NORTH ROAD, TURN RIGHT INTO 3RD AVENUE JOIN DINKELMAN ROAD, TURN RIGHT INTO SHEPSTONE ROAD, TURN RIGHT INTO CROMPTON STREET, TURN RIGHT INTO LAUGHT ROAD, TURN LEFT INTO GLENUGIE ROAD, TURN RIGHT INTO OLD MAIN ROAD, RICHMOND ROAD, TURN RIGHT INTO ALEXANDER ROAD, TURN LEFT INTO MALCOM ROAD, TURN RIGHT INTO CIRCUIT ROAD, TURN RIGHT INTO CLARK ROAD, TURN LEFT UNTO ALEXANDER ROAD TO A DESIGNATED TAXI STOP, AND RETURN ALONG THE SAME ROUTE TO KK TAXI RANK.

×.	14			
1		transport		GAZETTE
2		Department: Transport		LGKZNG29-2018- OCT
	ANSIENAUNE SAME	Province of KwaZulu-Natal		REGION: ALL
1)	Application	Number: APP0104834	2)	Gazette Number: LGKZNG29-2018-OCT
3)	Applicant: D ID NO. 60102 Association:		4)	<b>Applicant Address:</b> P O BOX 475 MARGATE
				4275
5)	Existing Lice ID NO. 58103	ence Holder: ZE MZOBE 305469089	6)	Existing Licence Holder Address: P.O. BOX 109 MARGATE MARGATE KWA-ZULU NATAL 4285
7)		ication: DECEASED TRANSFER	8)	Operating Licence Number: LKNKZN0153776
9)			10)	1 X 11 (SEATED) + 0 (STANDING)
11)	Region: UGL			
12.1	PROCEEI /NZIMAKV ENKONEI STORE, 1 PORT ED RIGHT TC	D ALONG BREAMER ROAD TOWARDS IZING WE ROAD, ENKONENI STORE- DROP OFF A NI TOWARDS NZIMAKWE, PROCEED ALON TURN LEFT D861 TO WOZA, PROCEED TO E WARD, PROCEED PASS THONGASI SCHOO DWARDS PORT EDWARD TAXI RANK, SAME	Golw ND Pi IG, Pa Bhami Dl, Th	T EDWARD TURN LEFT INTO BREAMER ROAD. ENI, TURN RIGHT- GRAVEL ROAD BREAMER CK UP, PROCEED ALONG GRAVEL ROAD – SS ENTABENI SCHOOL, PROCEED SOMPISI BULA TAXI RANK, THONGASI ROAD TOWARDS IONGASI TAXI RANK, BALULA ROAD, TURN TINE BACK.
12.2	PORT ED	WARD TO WOZA / NZIMAKWE ROUTE.		
	TOWARD ROAD <sup>-</sup> INTO IZIN THONGA	TARR ROAD, PROCEED TO MUNSTER ROA IGOLWENI GRAVEL ROAD PASS JERICHO	, TUR D ?ML STORI	N ROAD ROBOT, PROCEED R61 TOLL N LEFT TOWARDS IZINGOLWENI. NZIMAKWE JNSTER SHOPPING CENTRE, TURN RIGHT E PICK UP AND DROP OFF AT GATE STORE, D, PROCEED STRAIGHT ALONG WOZA ROADD,
12.3	TRIBAL A AND MAR ROAD, PF ALONG T NKOTHAI	REA, PORT EDWARD/ IZINGOLWENI TARR RGATE TAXI RANK, PROCEED WITH GRAVE	ROAE	KA TAXI RANK, TURN RIGHT OKHUSHWINI
12.4	ROBOT, A AND DRC TOWARD BUS STO TURN RIC DROP OF UVONGO TO SHELI TOWARD R61TURN CORNNE IN RYDEF	AT THE ROBOT TURN LEFT TO R61 AND PF OP OFF AT MUNSTER, PROCEED TO TRAFA IS SAN LAMEER PICK UP AND DROP OFF M P PICK UP AND DROP. PROCEED STRAIGH GHT WITH ALFORD TO R620, PROCEED WITH IS AT MANABA BUS STOP, PROCEED WITH BUS STOP, PROCEED TO ST MICHAELS P LY BEACH STOP AT ABRI SPIES PICK UP A S MC DONALDS FARM STOP AND DROP O I RIGHT AT QUARRY ROAD INTERSECTION	Rocee Lgar Iarin/ It wit Th R6: Mari Ick ui ND DF FF PO I Turn Eet Tu O Pof	A BEACH PROCEED TOWARDS SOUTHBROOM TH R61, TURN LEFT TO ALFORD ROAD AND 20 MARINE DRIVE TO MANABA PICK UP AND NE DRIVE UVONGO PICK UP AND DROP OFF P AND DROP OFF AT ST MICHAELS, PROCEED ROP OFF, PROCEED WITH MARINE DRIVE RT SHEPSTONE TECHNIKON PROCEED WITH N LEFT IN BAZLEY ROAD TURN LEFT INTO JRN RIGHT IN DENNIS SHEPSTONE TURN LEFT RT SHEPSTONE TAXI RANK SAME ROUTE
12.5		WARD TO MARGATE.	,	
	AND PRC TRAFALG MARINA E STRAIGH	CEED WITH R61 TOWARDS MUNSTER PIC GAR PICK UP AND DROP OFF AND PROCEE	K UP / D TO\ OM BU O AND	

	<b>transport</b> Department:         Transport         Province of KwaZulu-Natal	GAZETTE LGKZNG29-2018- OCT REGION: ALL
12.6	GCILIMA TO MARGATE GCILIMA TAXI RANK.	
	FROM GCILIMA R-D MARGATE, SERVICE TURN LEFT NKAMPINI-MBAN OFF MQADI STOPPING ZONE, TURN RIGHT D203- BHOKODISA, STOP THANDOKUHLE STORE/SHAKA STORE DROP OFF AND PICK UP, PRC R61 TOWARDS MARGATE, TURN LEFT AT RAMSGATE TURN OFF, TU TURN LEFT IN MARINE DRIVE, TURN INTO EMOYENI TAXI RANK, RET	AT MHLABULUNGILE SCHOOL, DCEED ALONG D203, TURN LEFT JRN RIGHT AT ALFORD AVENUE,
12.7	MVUTSHINI TO MARGATE.	
	FROM MVUTSHINI STAR POINTS TAXI RANK, PROCEED WITH GRAVE UP AT MBHELE BUS STOP, TURN RIGHT TO D1091 AT BANGUNI STOP PROCEED THEN TURN LEFT INTO GRAVEL ROAD OATLANDS TOWAF INTO FASCADALE ROAD TO RAMSGATE PICK UP AND DROP OFF RAI MARGATE-PROCEED WITH MARINE DRIVE TURN RIGHT TO MARGAT TO MVUTSHINI.	RE PICK UP BANGUNI STORE, RDS GAMALAKHE, TURN RIGHT MSGATE TURN LEFT WITH R620 TO
12.8	8.GCILIMA ROUTE TO MARGATE.	
	FROM GCILIMA TAXI RANK, GCILIMA ROAD, MARGATE SERVICE TUR SCHOOL PICK UP AND DROP OFF, MQADI STOPPING ZONE TURN RIG MHLABULUNGILE SCHOOL, THANDOKUHLE / SHAKA STORE DROP O D203, TURN LEFT AT R61 TOWARDS MARGATE, TURN LEFT AT RAMS MARINE DRIVE, TURN RIGHT INTO EMOYENI TAXI RANK, AND RETUR	GHT D203 BHOKODISA, STOP AT FF AND PICK UP, PROCEED ALONG GGATE TURN OFF, TURN LEFT IN
12.9	.LAMONT ROUTE- MARGATE .	
	FROM MANKUNTSHANE RANK, TURN RIGHT GRAVEL ROAD D1091, S PROCEED ALONG D1091 GRAVEL ROAD, DLAMINI STOP PICK UP ANI SCHOOL STOPPING ZONE, PROCEED ALONG TO LUDIMALA CLINIC LAMONT BIG STOP ? DROP OFF AND PICK UP ? DIP TANK, TURN OFF NGWEMABALA, TURN TOWARDS SUNDUZA TAXI RANK. USE THE SAI TAXI RANK AND RETURN.	D DROP OFF, MTHOMBOTHI PICK UP AND DROP OFF ZONE, TO SERVICE ROAD

-

		<b>transport</b> Department: Transport Province of KwaZulu-Natal		GAZETTE LGKZNG29-2018- OCT REGION: ALL
1)	Application I	Number: APP0104836	2)	Gazette Number: LGKZNG29-2018-OCT
3)	Applicant: S ID NO. 78032 Association:		4)	Applicant Address: E410 UMLAZI TOWNSHIP P O BOX UMLAZI 4031
5)	Existing Lice ID NO. NOT A	nce Holder: NOT APPLICABLE APPLICABLE	6)	Existing Licence Holder Address: NOT APPLICABLE
7)	Type of appli	ication: NEW OPERATING LICENCE	8)	Operating Licence Number: NOTAVAILABLE
9)	Vehicle Type	: MINIBUS	10)	1 X 12 (SEATED) + 0 (STANDING)
11)	Region: NING	GIZMU 1		
12.1	1. ISIPING WHICH IS THOMAS T JUNCTI HIGHWAY ACCESS THE GATI	ONE WAY TRAFFIC, 1ST TURN RIGHT V AVENUE, 1ST TURN RIGHT WHICH IS CH ON, AND TURN RIGHT INTO PRINCE MC 7. START TO DROP OFFF AND ALL STOP ROAD TO PRINCE MSHIYENI HOSPITAL,	N SUPER WHICH IS HURCH L WAYIZEI 'S TO MS AND DR AND DR	MARKET TO JOIN ALEXANDER AVENUE THOMAS AVENUE, 1ST TURN RIGHT WHICH IS ANE, LEFT INTO ISIPINGO OLD MAIN ROAD TO NI DRIVE AND LEFT INTO MANGOSUTHU SHIYENI HOSPITAL AND TURN LEFT INTO OP OFF AT HOSPITAL AT RANK OUTSIDE OF THE FORWARD ROUTE IN REVERSE, AND ION TAXI RANK.

			<b>transport</b> Department: Transport Province of KwaZulu-Natal			GAZETTE LGKZNG29-2018- OCT REGION: ALL
1)	Ар	plication N	lumber: APP0104838	2)	Gazette Number: LGI	KZNG29-2018-OCT
3)	ID I	<b>NO</b> . 52110	D HLANGUZA 50793080 M.N.R (UMLAZI WEST) TAXI ASSOCIATION	4)	Applicant Address: BB 755 BHAMBHATH P O UMLAZI T/SHIP DURBAN KWA-ZULU NATAL 4066	A STREET
5)			nce Holder: NOT APPLICABLE APPLICABLE	6)	Existing Licence Hol NOT APPLICABLE	der Address:
7)	Ту	pe of appli	cation: NEW OPERATING LICENCE	8)	<b>Operating Licence N</b>	umber: 365105
9)	Vel	hicle Type	: MINIBUS TAXI	10)	1 X 9-16 (SEATED) +	0 (STANDING)
11)	Re	gion: NING	GIZMU 2			
12.1		RANK).	OF NGQWELE ROAD AND UKHOZI ROAD L			
	RIGHT INTO MANGOSUTHU HIGHWAY LEFT INTO JOSIAH DLAMINI ROAD RIGHT INTO MPEVU ROAD LEFT INTO ROAD NO 108075 AND RETURN LEFT TO MPEVU ROAD LEFT INTO SOQALABA AVENUE INTO SIQANDU ROAD AND RETURN ALONG SINQANDU INTO SOQALABA AVENUE RIGHT INTO MPEVU ROAD RIGHT INTO ROAD NO 1002 LEFT INTO ROAD 1103 RIGHT INTO MANGOSUTHU HIGHWAY AND PROCEED TO EZINDONDENI OFF LOAD AND LOAD TURN INTO THE M4 RIGHT INTO WEST STREET, FIELD STREET TO PINE TAXI RANK.				T INTO MPEVU ROAD OQALABA AVENUE INTO GHT INTO MPEVU ROAD HIGHWAY AND NTO WEST STREET,	
12.2		TAXI RAN FROM TH ROAD LEF	IE CORNER OF NGWELE ROAD AND UKHO FT INTO ROAD NO 1204 AND PROCEED TO	ZI RO EZINI	AD (UMLAZI STATION DONGENI OFFLOAD A	) ALONG NGQWELE ND LOAD TURN INTO M4
			D MOORE ROAD WARWICK AVENUE, ALICI ROAD, LOPOLD ROAD, MARKET, SERVICE			
12.3		. CORNE	R OF NGQWELE ROAD AND UKHOZI ROAD	UMLA	ZI STATION – JACOB	S.
		ROAD LEF MANGOSI (EZINDON HIMALAY/ INTO LER COAST RO 11.B. JACO	IE CORNER OF NGWELE ROAD AND UKHC FT INTO ROAD NO 804, INTO ZIHLAHLA RO UTHU HIGHWAY AND PROCEED TO CORN IGENI) OFFLOAD AND LOAD, INTO MANGO AS ROAD OFF RAMP, RIGHT INTO DURANT WICK ROAD, LEFT INTO CHAMBERLAIN RO DAD AND RETURN ALONG THE SAME ROL OBS VIA WEMA: MANGOSUTHU HIGHWAY, D CONTINUE AS PER ROUTE (A) ABOVE.	AD, R ER OF SUTH A RO/ DAD, L ITE.	IGHT INTO UKHOZI RO ROAD NO 1202 AND U HIGHWAY, M4(SOU AD, LEFT INTO LANSD EFT INTO BLUFF ROA	DAD, LEFT INTO MANGOSUTHU HIGHWAY THERN FREEWAY), DOWNE ROAD, RIGHT ND, LEFT INTO SOUTH
12.4		CORNER	OF NGQWELE ROAD AND UKHOZI ROAD	JMLAZ	ZI STATION - CLAIRWO	DOD.
		INTO ROA PROCEED RETURN ROAD NO LOAD AND PENDLEB IONTO MO	E CORNER OF NGWELE ROAD AND UKHO D 1103, RIGHT INTO SIMELANE ROAD INTO TO UMLAZI CC. ALONG SOUTH SPINAL ROAD, LEFT INTO 1103, LEFT INTO ROAD NO 1103, LEFT INTO D LOAD. INTO MANGOSUTHU HIGHWAY, LI URY ROAD, RIGHT INTO LEICHESTER ROAD	O MUGA O RO EFT IN AD, LE	GABE ROAD, RIGHT IN BE ROAD INTO SIMEI AD 1204 AND PROCEI ITO OLD SOUTH COAS FT INTO KENYON HO	ITO SOUTH SPINAL ROAD LANE ROAD, RIGHT INTO ED TO EZINDONGENI OFF ST ROAD, LEFT INTO WDEN ROAD, RIGHT
		REVERSE				

	<b>transport</b> Department:         Transport         Province of KwaZulu-Natal	GAZETTE LGKZNG29-2018- OCT
12.5	. CORNER OF NGQWELE ROAD AND UKHOZI ROAD UMLAZI STATION	
	FROM THE CORNER OF NGWELE ROAD AND UKHOZI ROAD (UMLAZ ROAD, RIGHT INTO MANGOSUTHU HIGHWAY, LEFT INTO JOSIAH DL INTO ROAD 1103, RIGHT INTO MANGOSUTHU HIGHWAY AND PROCE AND LOAD PROCEED FROM MANGOSUTHU HIGHWAY INTO ANS ALC (M21) TO SPRINGFIELD INDUSTERIAL AREA, DROPPING OFF PASSE DESIGNATED TAXI STOPS AND TURN LEFT INTO SEACOW LAKE RO LAKE TO INANDA ROAD (M21) AT ROCHDALE PARK INTERSECTION LEFT ONTO N2 AND RETURN TO UMLAZI ALONG THE SAME ROUTE CONDITIONS: NO PASSENGER MAY BE PICKED UP AT SPRINGFIELD AND SEACOW LAKE ROAD OTHER THAN THOSE DESTINED FOR UM	I STATION) ALONG NGQWELE AMINI ROAD, INTO ROAD 1102, LEFT EED TO EZINDONGENI, OFFLOAD ONG N2, RIGHT INTO INANDA ROAD ENGERS AND PICKING UP AT WAD AND RETURN ALONG SEACOW TURN RIGHT INTO INANDA ROAD, IN REVERSE. O PARK OR ALONG INANDA ROAD ILAZI.
12.6	CORNER OF NGQWELE ROAD AND UKHOZI ROAD UMLAZI STATION FROM THE CORNER OF NGWELE ROAD AND UKHOZI ROAD (UMLAZ ROAD LEFT INTO MANGOSUTHU HIGHWAY RIGHTR INTO ROAD 1403 ROAD NO 1204 AND PROCEED TO EZINDONGENI OFF LOAD AND LO HIGHWAY INTO M4 INTO WEST STREET RIGHT INTO TO POINT ROAI RIGHT INTO SHEPTONE STREET, LEFT INTO PINE STREET TO PINE TAXI RANK, LOAD AND RETURN IN REVERSE.	ZI STATION) ALONG NGQWELE 3, INTO ROAD 1203, RIGHT INTO DAD LEFT INTO MANGOSUTHU D, RIGHT INTO BAY TERRACE,
12.7	CORNER OF NGQWELE ROAD AND UKHOZI ROAD UMLAZI STATION FROM THE CORNER OF NGWELE ROAD AND UKHOZI ROAD (UMLAZ INTO ROAD 1103, LEFT INTO ROAD 1024 AND PROCEED TO EZINDOU FREEWAY, N3 (WESTERN FREEWAY), RIGHT INTO RICHMOND ROAD RIGHT INTO ALBERT ROAD, LEFT INTO ALEXANDRA ROAD, LEFT INT GILLITS ROAD, LEFT INTO RICHMOND ROAD, INTO OLD MAIN ROAD, RIGHT INTO HILL STREET AND PROCEED TO TAXI RANK AND PROC ALONG THE SAME ROUTE IN REVERSE	I STATION) ALONG NGQWELE ROAD NGENI OFFLOAD AND LOAD. N2 D, LEFT INTO WESTMEAD ROAD, TO TRAFFORD ROAD, RIGHT INTO , RIGHT INTO CROMPTON STREET,
12.8	CORNER OF NGQWELE ROAD AND UKHOZI ROAD UMLAZI STATION FROM THE CORNER OF NGWELE ROAD AND UKHOZI ROAD (UMLAZ LEFT INTO MAGOSUTHU HIGHWAY AND PROCEED TO CORNER OF HIGHWAY(EZINDONGENI) OFF LOAD AND LOAD, MANGOSUTHU HIG FREEWAY), M13, LEFT INTO EDEN ROAD OFF RAMP, RIGHT INTO ST MAIN ROAD, RIGHT INTO ESCOM ROAD, LEFT INTO SHEPSTONE RO RIGHT INTO HILL STREET AND PROCEED TO TAXI RANK AND RETUF REVERSE.	ZI STATION) ALONG UKHOZI ROAD, ROAD 1202 AND MANGOSUTHU SHWAY, N2 FREEWAY, N3 (WESTERN FAPLETON ROAD, LEFT INTO OLD DAD, RIGHT INTO CROMPTON ROAD,
12.9	CORNER OF NGQWELE ROAD AND UKHOZI ROAD UMLAZI STATION FROM CORNER OF NGQWELE ROAD ND UKHOZI ROAD (UMLAZI STATION INTO MANGOSUTHU HIGHWAY, LEFT INTO JASIAH DLAMINI ROAD, I INTO ROAD 108075 AND RETURN, LEFT INTO MPEVU ROAD, LEFT IN SINQANDU ROAD AND RETURN ALONG ISINQANDU ROAD INTO SOO MPEVU ROAD, RIGHT INTO ROAD 1002, LEFT INTO ROAD 1103, RIGH AND PROCEED TO EZINDONGENI, OFFLOAD AND LOAD, N2 FREEWA LEFT EDEN ROAD OFF RAMP, RIGHT INTO STAPLETON ROAD, LEFT CROMPTON STREET, RIGHT INTO HILL STREET AND PROCEED TO T ALONG THE SAME ROUTE IN REVERSE.	ATION) ALONG UKHOZI ROADRIGHT RIGHT INTO MPEVU ROAD , LEFT ITO SOQALABA AVENUE INTO QALABA AVENUE, RIGHT INTO IT INTO MANGOSUTHU HIGHWAY AY, N3(WESTERN FREEWAY), M13, INTO OLD MAIN ROAD, LEFT INTO
12.10	CORNER OF NGQWELE ROAD AND UKHOZI ROAD UMLAZI STATION FROM CORNER OF NGQWELE ROAD AND UKHOZI ROAD (UMLAZI ST LEFT INTO ROAD 804 INTO ZIHLAHLA ROAD RIGHT INTO UKHOZI RO HIGHWAY AND PROCEED TO CORNER OF ROAD 1202 AND MANGOS OFF LOAD AND LOAD TURN LEFT INTO ROAD NO 2003 AND PROCEE UMLAZI STATION ALONG OF THE ROUTES BELOW.	TATION) ALONG NGQWELE ROAD DAD LEFT INTO MANGOSUTHU SUTHU HIGHWAY (EZINDONGENI)

		transport		CAZETTE
2		Department:		GAZETTE LGKZNG29-2018-
	HIE SAME	Transport Province of KwaZulu-Natal		OCT REGION: ALL
12.11	CORNER	OF NGQWELE ROAD AND U	KHOZI ROAD UMLAZI STATION - EZI	
	RIGHT IN INTO ROA AND LOA REUNION	TO MANGOSUTHU HIGHWAY AD NO 1103 RIGHT INTO MAI D TURN RIGHT INTO VENI YI	AD AND UKHOZI ROAD (UMLAZI STA / LEFT INTO JOSAIH DLAMINI ROAD, NGOSUTHU HIGHWAY AND PROCEEI ENI ROAD INTO ROAD NO 12 INTO OI SSENGERS AND RETURN ALONG OL BUZINI TAXI RANK.	INTÓ ROAD NO 1102 LEFT D TO EZINDONGENI OFF LOAD LD SOUTH COAST ROAD TO
12.12	CORNER	OF NGQWELE ROAD AND U	KHOZI ROAD UMLAZI STATION - EMS	SHIYENI HOSPITAL.
	TURN LEI MANGOS TO MSHIN	T INTO MANGOSUTHU HIGI UTHU HIGHWAY (EZINDONG	AD AND UKHOZI ROAD (UMLAZI STA HWAY AND PROCEED TO CORNER O ENI) OFF LOAD AND LOADTURN LEF DFF AND PICKING UP PASSENGERS	F RÓAD NO 1202 AND T INTO THE ROAD LEADING
12.13	CORNER	OF NGQWELE ROAD AND U	KHOZI ROAD UMLAZI STATION - DAL	TON ROAD TAXI RANK.
	ROAD LE 1403, LEF EZINDON FREEWA DRIVE, IN TO DALTO	FT INTO MANGOSUTHU HIG T INTO PHILA NDWANDWE I GENI OFF LOAD AND LOAD, Y) LEFT INTO EDWIN SWALE ITO UMBILO ROAD, GALE ST ON TAXI RANK ALTERNATIVI ORE ROAD INTO WILLAMS R	DAD AND UKHOZI ROAD (UMLAZI STA HWAY, RIGHT INOT ROAD 1204, LEFT ROAD, LEFT INTO MANGOSUTHU HIG LEFT INTO MANGOSUTHU HIGHWAY S OFF RAMP, INTO SOUTH COAST R REET, MOORE ROAD, RIGHT INTO S ELY SOUTH COAST ROAD, WISLEY R OAD/SYDNEY ROAD TO DALTON TAX	T INTÓ ROAD 1203, INTO ROAD GHWAY AND PROCEED TO Y INTO M4(SOUTHERN COAD INTO EDWIN SWALES VC YNEY ROAD/WILLIAMS ROAD COAD, MAYDON ROAD, LEFT
12.14	.CORNER	OF NGQWELE ROAD AND U	IKHOZI ROAD UMLAZI STATION - BLU	JFF.
	LEFT INTO INTO SOL M4(SOUT LEFT INTO ROAD, LE COAST R TO THE S PASSENC	O MANGOSUTHU HIGHWAY, OMON MAHLANGU ROAD, L HERN FREEWAY), HIMALAY O TARA ROAD, INTO GRAY'S FT INTO LIGHT HOUSE ROA OAD, LEFT INTO SOUTH CO TARING POINT AS PER FOR GERS ALONG THE ROUTE O	AD AND UKHOZI ROAD (UMLAZI STA LEFT INTO ROAD NO 403 RIGHT INTO EFT INTO MANGOSUTHU HIGHWAY, S OFF RAMP INTO SERVICES ROAD I S INN ROAD AND PROCEED RIGHT IN D, LEFT INTO BLUFF ROAD (M16), AN AST ROAD RIGHT INTO MANGOSUTH WARD ROUTE IN REVERSE.CONDITI THER THEN THOSE DESTINED FOR U	D VEŃI YENI ROAD, RIGHT MANGOSUTHU HIGHWAY RIGHT INTO DURANTA ROAD, ITO TARA ROAD INTO WESLEY ND PROCEED TO SOUTH IU HIGHWAY AND PROCEED ION: NO PICKING UP OF JMLAZI.
12.15	CORNER	OF NGQWELE ROAD AND U	IKHOZI ROAD UMLAZI STATION - SOI	UTH COAST ROAD.
	ROAD INT MAPHUTH MAPHUTH ROAD NC MANGOS AND RET IN REVER	TO ROAD 1103,RIGHT INTO N HA ROAD AND RETURN ALO HA ROAD AND RETURN ALO 1103, LEFT INTO ROAD NO UTHU HIGHWAY, OLD SOUT URN ALONG SOUTH COAST RSE.	AD AND UKHOZI ROAD (UMLAZI STA MABHUDA ROAD, LEFT INTO MQANG, NG MAPHUTHA ROAD, LEFT INTO MO NG NAPHUTHA ROAD, RIGHT INTO M 1204 AND PROCEED TO EZINDONGE H COAST ROAD, SOUTH COAST ROA ROAD, RIGHT INTO MANGOSUTHU H	ALA ROAD, RIGHT INTO DANGALA ROAD, RIGHT INTO IABHUDA ROAD, RIGHT INTO ENI OFFLOAD AND LOAD INTO AD, RIGHT INTO SIRDAR ROAD HIGHWAY TO UMLAZI,RETURN
		BURY ROAD UNTIL REACHIN		

		transport		GAZETTE
2		Department: Transport Province of KwaZulu-Natal		LGKZNG29-2018- OCT
	ante a			REGION: ALL
1)	Application I	Number: APP0104839	2)	Gazette Number: LGKZNG29-2018-OCT
	Applicant: V <sup>-</sup> ID NO. 64040 Association:		<b>4)</b> 6.	Applicant Address: 11263 ASHWOOD MARIANHILL 3605
	Existing Lice ID NO. 64101	nce Holder: BE SITHOLE 05650084	6)	Existing Licence Holder Address: P O BOX 10628 MARIANHILL, PINETOWN KWAZULU-NATAL KWA-ZULU NATAL 3601
	<b>Type of appl</b> OPERATING	cation: DECEASED TRANSFER AND NEW LICENCE	/ 8)	Operating Licence Number: LKNKZN016245
9)	Vehicle Type	: MINIBUS TAXI	10)	1 X 9-16 (SEATED) + 0 (STANDING)
11)	Region: DUR	BAN WEST		
	LEFT INTO ALONG TI PROCEEL ROAD BE ANDERSO RETURN TURN LEF	D ALBERT ROAD. RIGHT TURN INTO WES HE RESIDENTIAL AREA AT EMMAUS TO A D ALONG EMMAUS ROAD, TURN RIGHT IN COMING OLD MAIN ROAD (M31). TURN R DN TAXI RANK IN PINETOWN ROUTE BACK TO THE STARTING POINT A FT INTO ANDERSON STREET AND LEFT IN	STMEAE A DESIG NTO WE IGHT IN AT TSHE NTO OL	HEN TURN LEFT INTO ALEXANDER ROAD AND D ROAD AND LEFT INTO EMMAUS ROAD. DRIVE GNATED PICK-UP POINT/ DROP-OFF POINT AND ESTMEAD ROAD, THEN LEFT INTO RICHMOND NTO ANDERSON STREET AND PROCEED TO IELIMNYAMA: FROM ANDERSON TAXI RANK LD MAIN ROAD (M31) BECOMING RICHMOND ISING THE FORWARD ROUTE IN REVERSE.
12.2	1.NB. ALL MUNICIPA 2.NO PICH JURISDIC THE STAF 3).PASSE WHICH SI 4).ENTRY PERMISS 5).WITHO ROUTE, A PASSENG SUPPLIED 6).AT RAM IN THE DE 7.RANK P PROD IN PA 8.THE ALI HAS BEEI SHOULD DUE TO I THE BOAI RETURNE	PASSENGERS WILL BE PICKED UP AND ALITY FOR SUCH PURPOSES. (UP OF PASSENGERS WILL BE EFFECTE TION OF THE ASSOCIATION SAVE PASSI RTING POINT. NGERS MAY BE PICK UP AND SET DOWN HALL EXCLUDE BUS STOPS. OR RANKING ON PRIVATE PROPERTY IS ION OF THE LANDLORD, A COPY OF WHI UT HAVING ENTERED INTO AN AGREEMI S CONTEMPLATED BY SECTION 88(2) (B GERS ON SUCH ROUTE IS NOT PERMITTE D TO THE BOARD. IKS, WHETHER ON-STREET OR OFF-STR EMARCATED AREA MAY OCCUPY THE RA EMMITS OR LETTERS OF AUTHORITY MU UCED IN RESPECT OF ALL RANKS IN MU PARTICULAR MAJOR TOWNS AND CITIES RTICULAR INTER-PROVINCIAL DESTINATION OF ANY ROUTE OR PORTION N APPROVED AND ALLOCATED IN GOOD IT TRANSPIRE THAT THE ROUTE OR POF I HAVING BEEN APPROVED BASED ON IN	ED IN AI ENGER: NONLY NOT F CH MUS ENT WI OF AC ED. A C EET, OI NK. E2 JST BE NICIPA S AND I FIONS. OF A RC FAITH. TION T NCORR UCH IN	IST BE SUPPLIED TO THE BOARD. ITH OTHER OPERATORS ON A COMMON CT 22 OF 2000, THE PICKING UP OR SETTING OF COPY OF SUCH AGREMNET MUST BE INLY THE TAXIS THAT CAN BE ACCOMODATED EXCESS VEHICLES MUST HOLD ELSEWHERE. AL AREAS, IN ROUTE IS SUBJECT TO THE CONDITION THAT IT AND THAT SUCH ROUTE WILL BE INVALID THEREOF WILL, OR HAS CAUSED CONFLICT RECT OR FALSE INFORMATION SUPPLIED TO ISTANCE THE OPERATING LICENCE MUST BE

2		<b>transport</b> Department: Transport Province of KwaZulu-Natal		GAZETTE LGKZNG29-2018- OCT REGION: ALL
1)		Number: APP0104843	2)	Gazette Number: LGKZNG29-2018-OCT
3)	Applicant: N ID NO. 70051 Association:		4)	Applicant Address: U 376 UMLAZI UMLAZI, DURBAN KWA ZULU NATAL KWA-ZULU NATAL 4031
5)	Existing Lice ID NO. NOT A	nce Holder: NOT APPLICABLE APPLICABLE	6)	Existing Licence Holder Address: NOT APPLICABLE
7)	Type of appl	cation: NEW OPERATING LICENCE	8)	Operating Licence Number: LKNKZN0146977
9)	Vehicle Type	: MINIBUS TAXI	10)	1 X 9-16 (SEATED) + 0 (STANDING)
11)	Region: NING	GIZMU 2		
12.1	PROCEED ISIPINGO REVERSE	O TO M.R. 60 AND TURN LEFT INTO AND AI OR PROSPECTON AS PER ROUTES 6.1 OI 	LONG R 6.2 /	DAD, LEFT INTO 2104, LEFT INTO 2103 AND UMBUMBULU ROAD (M 35) AND PROCEED TO AND RETURN ALONG THE SAME ROUTE IN
12.2	DINGANE	AVENUE, RIGHT INTO NGWENYA GROOV LE LANE AND PROCEED TO SIMELANE DR	E, LEF IVE. E	, RIGHT INTO BHUBESI LANE, RIGHT INTO FT INTO BOYI SIMELANE AVENUE, LEFT INTO ENTER SOUTH SPINAL ROAD, LEFT INTO 2104, ROAD (M 35) AND PROCEED AS PER ROUTE NO
12.3		35, LEFT INTO OLD MAIN ROAD, LEFT INT( AND PROCEED TO ISIPINGO TAXI RANK C 		
12.4	INTO JOII AND TUR ROAD AN IN REVER ROUTE 3. SECTION MAIN RO/ ROAD TU TURN RIC WEST ST STREET F OF ALBEF ROAD, U HIMALAY. UMLAZI.II STREET, AT QUEE OF PINE S QUEEN S OF SMITH OFF RAM JOIN JEFI	VER ROAD AND PROCEED INTO PROSPECT N RIGHT INTO PROSPECTON ROAD AND F D PROCEED INTO OLD MAIN ROAD AND P ISE. 3 TO DURBAN, 2206QB2209WC00049174, F S AND GOES TO M35 WITH THE FOLLOWIN AD ENTERED TO JEFFELS ROAD CONTINU RN LEFT OF N2 CONTINUE TO M4 (INKOSI SHT OF WARWICK AVENUE GOES TO THE REET ALIGHT ONLY, TURN WITH LEFT OF ENTER TO QUEEN STREET AT THE RANK ( RT STREET, LEFT OF LEOPOLD STREET, L MBILO ROAD / SARMA ROAD, EDWIN SWA AS ROARD, RIGHT OF M14 INTO N2 CONTI N M4 (INKOSI ALBERT LUTHULI) TURN RIGI TURN RIGHT TO VICTORIA STREET, AND TO N STREET OR GOES TO QUEEN STREET A STREET, WE TURN TO LEFT CONTINUE WI TREET TAXI RANK TURN LEFT OF GREY S I STREET CONTINUED TO M14, AND CONT P ENTER WITH RIGHT OF PROSPECTON F FELS ROAD ENTER TO OLD MAIN ROAD,AI	TON I PROCE ROCE CONSTRUCT STATE ROCE CONSTRUCT CONSTRUC	WITH THE ABOVE ROUTE WHICH GOES TO WEST STREET, TURN LEFT OF RUSSELS RIGHT WITHQUEEN STRET AND GO TO RANK URN LEFT OF GREY STREET AND TURN RIGHT EVIS LANE IN THE RANK.RETURNSTART AT TO CONTINUE TO BROAD STREET TURN RIGHT D TO N2 AND TURN LEFT TO PROSPECTION CONTINUE WITH LEFT OF WILCOX ROAD, AND JRN RIGHT OF UMBUMBULULU ROAD (M35) KI RANK WE TURN LEFT AND GOES TO SAVILLE

	<b>transport</b> Department:         Transport         Province of KwaZulu-Natal	GAZETTE LGKZNG29-2018- OCT REGION: ALL
12.5	FROM ABOVE SECTIONS AND GOES TO M35 WITH THE FOLL LEFT PF OLD MAIN ROAD ENTERED TO JEFFELS ROAD CON PROSPECTION ROAD TURN LEFT OF N2 CONTINUE TO M4 (II MOORE ROAD TURN RIGHT OF WARWICK AVENUE GOES TO RIGHT OF WEST STREET ALIGHT ONLY, TURN WITH LEFT OF VICTORIA STREET ENTER TO QUEEN STREET AT THE RANK	OWING ROUTES 2103 AND M.R 60 TURN TINUE TO WILCOX ROAD TURN RIGHT OF NKOSI ALBERT LUTHULI), GOES LEFT OF THE RANK AT CITY MARKET ENTER WITH FIELD STREET ENTER WITH RIGHT OF
	TO QUEEN STREET TAXI RANK, RIGHT OF ALBERT STREET, MARKET ROAD INTO WILLIAMS/ SYDNEY ROAD, UMBILO RO OF SOUTH COAST ROAD, LEFT OF HIMALAYAS ROARD, RIGH ABOVE ROUTE WHICH GOES TO UMLAZI. IN M4 (INKOSI ALBERT LUTHULI) TURN RIGHT OF WEST STR TURN RIGHT TO VICTORIA STREET, AND TURN RIGHT WITH STREET OR GOES TO QUEEN STREET AND TURN LEFT OF G STREET, WE TURN TO LEFT CONTINUE WITH DEVIS LANE IN	AD / SARMA ROAD, EDWIN SWALES, RIGHT IT OF M14 INTO N2 CONTINUE WITH THE EET, TURN LEFT OF RUSSELS STREET, QUEEN STRET AND GO TO RANK AT QUEEN GREY STREET AND TURN RIGHT OF PINE
	FROM QUEEN STREET TAXI RANK TURN LEFT OF GREY STR RIGHT OF SMITH STREET CONTINUED TO M14, AND CONTIN PROSPECTION OFF RAMP ENTER WITH RIGHT OF PROSPEC WILCOX ROAD, AND JOIN JEFFELS ROAD ENTER TO OLD MA	UED TO N2 AND TURN LEFT TO TON ROAD, CONTINUE WITH LEFT OF
	AND TURN RIGHT OF UMBUMBULULU ROAD (M35) AND GOE TAXI RANK WE TURN LEFT AND GOES TO SAVILLE STREET RETURN BACK AS WE MENTIONED ABOVE.	
12.6	FROM M35, LEFT INTO OLD MAIN ROAD, RIGHT INTO JEFFEI PROCEED INTO PROSPECTON ROAD, RIGHT INTO AVENUE I PROSPECTON ROAD AND PROCEED, INTO OLD MAIN ROAD FORWARD ROUTE IN REVERSE.	EAST, RETURN AND TURN RIGHT INTO
12.7	CONDITIONS - BHEKITHEMBA TAXI ASSOCIATION	
	1.PASSENGERS MAY BE PICKED UP AND / OR SET DOWN ON STOPS, WHICH WILL EXCLUDE BUS STOPS.	ILY AT DESIGNATED TAXI RANKS OR TAXI
	2. ENTRY OR RANKING ON PRIVATE PROPERTY IS NOT PER PERMISSION OF THE LANDLORD, A COPY OF WHICH MUST B	
	3. WITHOUT HAVING ENTERED INTO AN AGREEMENT WITH ( ROUTE, AS CONTEMPLATED IN SECTION 88(2)(B) OF ACT 22 DOWN DOWN OF PASSENGERS ON SUCH ROUTE IS NOT PE AGREEMENT MUST BE SUPPLIED TO THE BOARD	OF 2000, THE PICKING UP AND SETTING
	4. AT RANKS, WHETHER ON STREET OR OFF-STREET, ONLY ACCOMMODATED IN THE DEMARCATED AREA MAY OCCUPY HOLD ELSEWHERE AT DESIGNATED HOLDING AREAS 5. RANK PERMITS OR LETTERS OF AUTHORITY MUST BE PR RESPECT OF ALL RANKS IN MUNICIPALITY ARREARS, IN PA MAJOR TOWN AND CITIES.	THE RANK, EXCESS VEHICLES MUST
	6. THE ALLOCATION OF ANY ROUTE OR PORTION OF A ROU TO THE CONDITION THAT IT HAS BEEN APPROVED AND AL GOOD FAITH AND THAT SUCH ROUTE WILL BE INVALID SH TRANSPIRE THAT THE ROUTE PORTION THEREOF WILL, O CONFLICT DUE TO IT HAVING BEEN APPROVED BASED ON FALSE INFORMATION SUPPLIED TO THE BOARD OR AS RE ERROR. IN SUCH INSTANCE THE OPERATING LICENSE MU	LOCATED IN OULD IT R HAS CAUSED I INCORRECT OR SULT OF AN
	RETURNED TO THE BOARD FOR CORRECTION. 7. THE VEHICLE MUST BE COVERED BY MOTOR VEHICLE IN WELL AS PERSONAL LIABILITY INSURANCE.	SURANCE AS

		<b>transport</b> Department: Transport Province of KwaZulu-Natal			GAZETTE LGKZNG29-2018- OCT REGION: ALL	
1) A	pplication N	Number: APP0104852	2)	Gazette Number: LGP	KZNG29-2018-OCT	
	<b>5 NO</b> . 79020	BR NGOBESE 31142086 NQUTHU DISTRICT PIONEERS TAXI	4)	Applicant Address: P.O BOX 436 NQUTHU 3135		
		nce Holder: NOT APPLICABLE APPLICABLE	6)	Existing Licence Hole NOT APPLICABLE	der Address:	
7) T	ype of appli	cation: NEW OPERATING LICENCE	8)	Operating Licence No	umber: NOTAVAILABLE	
9) V	ehicle Type	: MINIBUS	10)	1 X 14 (SEATED) + 0	(STANDING)	
11) R	egion: UMZ	INYATHI				
12.1	KWALINI <sup>-</sup>	UTHU TAXI RANK ALONG THE SAME ROUT TURN LEFT INTO AND ALONG R34,WHICH I ENI TAXI RANK AND RETURN THE FORWAF	BECO	MES MAIN ROAD AND		
12.2		UTHU TAXI RANK INTO AND ALONG R68 A DYI QHUDENI AND RETURN TO NQUTHU W				
12.3	FROM SIE	BONGILE ALONG L1993 INTO R68 AND PRO	CEED	) INTO NQUTHU TAXI F	RANK AND RETURN.	
12.4		BULULWANE SUB TAXI RANK INTO AND AI K AND RETURN.	LONG	D1297 INTO R68 AND	PROCEED TO NQUTHU	
12.5		/AMBATHA TRADING STORE INTO AND ALC TAXI RANK AND RETURN ALONG THE FOR				
12.6	FROM AU TAXI RAN	GUSTINE'S SCHOOL INTO AND ALONG D13 K AND RETURN ALONG THE FORWARD RC	361,R DUTE	IGHT INTO R68 AND PI IN RESERVE.	ROCEED TO NQUTHU	
12.7	THE FOR	UTSHANA SUB RANK INTO AND ALONG RE WARD ROUTE IN RESERVE				
12.8	FORWAR	ATHI DAM SUB RANK INTO AND ALONG R6 D ROUTE IN RESERVE.				
12.9	NQUTHU	ANDLWANA SUB RANK INTO AND ALONG P TAXI RANK AND RETURN ALONG THE FOR	WAR	D ROUTE IN REVERSE		
12.10	TAXI RAN	EPHENI SUB TAXI RANK INTO AND ALONG K AND RETURN ALONG THE FORWARD RO	DUTE	IN RESERVE.		
12.11	TAXI RAN	BULULWANE SUB TAXI RANK INTO AND AI K AND RETURN.				
12.12	RANK AN	AZAKAZI SUB TAXI RANK INTO AND ALONO D RETURN.				
12.13	AND RET		,			
12.14		ACE SUB RANK INTO AND ALONG P53 TO		-	-	
12.15	NZIMAND	FROM GRACE SUB RANK, INTO AND ALONG P54, INTO R34, RIGHT INTO P251 AND PROCEED TO NZIMANDE MINE AND RETURN.				
12.16		ACE SUB RANK, INTO AND ALONG P54, IN E MINE AND RETURN.	TO R3	34, RIGHT INTO P251 A	ND PROCEED TO	
12.17	FROM GR	FROM GRACE SUB RANK TO MONDLO ALONG P411 AND RETURN.				
12.18		ACE SUB RANK TO DUNDEE, INTO AND AL FORIA STREET, RIGHT INTO SMITH STREE				
12.19		ACE SUB RANK TO VRYHEID, INTO AND A HURCH STREET, TO THE VRYHEID TAXI RA			) ALONG P34-2, INTO	
12.20	FROM GR P33, LEFT	ACE SUB RANK TO KINGSLEY, INTO AND A INTO KINGSLEY, INTO AN APPROVED TA	ALON XI RAI	G P54 TO BLOODRIVE	R, LEFT INTO P34-2, INTO	

		<b>transport</b> Department: Transport Province of KwaZulu-Nata	I	GAZETTE LGKZNG29-2018- OCT REGION: ALL
12.21		ACE SUB TAXI RANK, INTO D UTRECHT TAXI RANK AN		(P41), AND PROCEED TO UTRECHT,
12.22	1. PASSE STOPS, W 2. ON THE DUNDEE, LEAVING 3. ON THE MAGISTE 4. ENTRY WRITTEN BEFORE I 5. WITHO ROUTE, A OF PASSE SUPPLIEE 6. AT RAI ACCOMM HOLD ELS 7. RANK F OF ALL RAI PARTICUI 8. THE VE LIABILITY 9. THE AL HAS BEEE IT TRANS HAVING E OR AS A F	HICH SHALL EXCLUDE BU INBOUND TRIP TO DURB LADYSMITH, AND JOHANN THE MAGISTERIAL OF NQ RETURN TRIP TO NQUTH RIAL DISTRICT OF NQUTH OR RANKING ON PRIVATE PERMISSION OF THE LANN JPLIFTING THE OPERATIN JT HAVING ENTERED INT( S CONTEMPLATED BY SE ENGERS ON SUCH ROUTE OT THE BOARD. IKS, WHETHER ON-STREE ODATED IN THE DEMARC/ SEWHERE AT DESIGNATED FRMITS OR LETTERS OF ANKS IN MUNICIPAL ARRE LAR IN RESPECT OF INTEF HICLE MUST BE COVERED INSURANCE. LOCATION OF ANY ROUTE N APPROVED AND ALLOC/ PIRE THAT THE ROUTE OF EEN APPROVED BASED (	S STOPS. AN, PIETERMARITZBURG, EM IESBURG NO PASSENGERS M JTHU UNTIL REACHING THE I U, NO PASSENGERS MAY BE J. PROPERTY IS NOT PERMITT DLORD, A COPY OF WHICH M G LICENCE D AN AGREEMENT WITH THE CTION 88 (2) (B) OF ACT 22 OI IS NOT PERMITTED. A COPY T OR OFF-STREET, ONLY TH TED AREA MAY OCCUPY TH D HOLDING ARREARS. AUTHORITY MUST BE PRODL ARS, IN PARTICULAR MAJOR COR PORTION OF HE ROUTE TOR PORTION OF HE ROUTE TED IN GOOD FAITH AND SU PORTION THEREOF WILL, C N INCORRECT OR FALSE INF	E SET DOWN UNTIL REACHING THE TED WITHOUT THE MUST BE SUPPLIED TO THE BOARD OTHER OPERATORS ON A COMMON OF 2000, PICKING UP OR SETTING DOWN OF SUCH AGREEMENT MUST BE HE TAXIS THAT CAN BE HE RANK, EXCESS VEHICLES MUST UCED WHEN UPLIFTING, IN RESPECT R TOWNS AND CITIES AND IN
12.23		UTHU TAXI RANK TO POIN DOWN OF PASSENGERS E		F KZN ONLY. NO PICKING UP OR
12.24				AIN ROAD (P36-2 AND RETURN ALONG DOWN PASSENGERS EN ROUTE.
12.25		8 R9 PICKING UP AND DRO		AT MASONDO CROSSING WHICH RETURN ALONG THE FORWARD ROUTE

		<b>transport</b> Department: Transport <b>Province of KwaZulu-Natal</b>			GAZETTE LGKZNG29-2018- OCT REGION: ALL
1)	Application N	Number: APP0104859	2)	Gazette Number:	_GKZNG29-2018-OCT
3)	Applicant: ZE	BR NGOBESE	4)	Applicant Address P.O BOX 228 NQUTHU 3135	
5)	Existing Lice ID NO. NOT A	nce Holder: NOT APPLICABLE APPLICABLE	6)	Existing Licence H NOT APPLICABLE	
7)	Type of appli	ication: NEW OPERATING LICEN	ICE 8)	Operating Licence	• Number: NOTAVAILABLE
9)	Vehicle Type	: MINIBUS	10)	1 X 15 (SEATED) +	0 (STANDING)
11)	Region: UMZ	INYATHI			
12.1	KWALINI <sup>-</sup>	OUTHU TAXI RANK ALONG THE S TURN LEFT INTO AND ALONG R ENI TAXI RANK AND RETURN TH	34,WHICH BECC	DMES MAIN ROAD A	
12.2		OTHU TAXI RANK INTO AND ALC			
12.3		BONGILE ALONG L1993 INTO R6			
12.4	FROM MABULULWANE SUB TAXI RANK INTO AND ALONG D1297 INTO R68 AND PROCEED TO NQUTHU TAXI RANK AND RETURN.				
12.5		FROM KWAMBATHA TRADING STORE INTO AND ALONG D1347, RIGHT INTO P54 AND PROCEED TO NQUTHU TAXI RANK AND RETURN ALONG THE FORWARD ROUTE IN REVERSE.			
12.6		GUSTINE'S SCHOOL INTO AND AND KAND RETURN ALONG THE FO			PROCEED TO NQUTHU
12.7		UTSHANA SUB RANK INTO AND WARD ROUTE IN RESERVE	ALONG R68 TC	) NQUTHU TAXI RAN	IK AND RETURN ALONG
12.8		ATHI DAM SUB RANK INTO AND D ROUTE IN RESERVE.	ALONG R68 TO	NQUTHU TAXI RAN	K AND RETURN ALONG THE
12.9		ANDLWANA SUB RANK INTO ANI TAXI RANK AND RETURN ALON			
12.10		EPHENI SUB TAXI RANK INTO A IK AND RETURN ALONG THE FO			D PROCEED TO NQUTHU
12.1 <sup>,</sup>		BULULWANE SUB TAXI RANK IN IK AND RETURN.	ITO AND ALONG	G D1297 INTO R68 AI	ND PROCEED TO NQUTHU
12.12		AZAKAZI SUB TAXI RANK INTO A D RETURN.	AND ALONG D13	862, INTO R68 AND F	PROCEED TO NQUTHU TAXI
12.1:	B FROM ME AND RET	BOKODWE TO NQUTHU INTO AN URN.	D ALONG L1992	, INTO R68 PROCEE	D TO NQUTHU TAXI RANK
12.14	FROM GR	RACE SUB RANK INTO AND ALON	NG P53 TO NQU	THU TAXI RANK AND	D RETURN.
12.1		ACE SUB RANK, INTO AND ALO E MINE AND RETURN.	NG P54, INTO R	34, RIGHT INTO P25	1 AND PROCEED TO
12.10		ACE SUB RANK, INTO AND ALO E MINE AND RETURN.	NG P54, INTO R	34, RIGHT INTO P25	1 AND PROCEED TO
12.1	FROM GR	RACE SUB RANK TO MONDLO AL	ONG P411 AND	RETURN.	
12.18		ACE SUB RANK TO DUNDEE, IN TORIA STREET, RIGHT INTO SM			
12.19		ACE SUB RANK TO VRYHEID, IN HURCH STREET, TO THE VRYHE			ND ALONG P34-2, INTO
12.20		ACE SUB RANK TO KINGSLEY, I I INTO KINGSLEY, INTO AN APPI			VER, LEFT INTO P34-2, INTO

12.21		<b>transport</b> Department: Transport Province of KwaZulu-Natal RACE SUB TAXI RANK, INTO AND O UTRECHT TAXI RANK AND RE	) ALONG P54, INTO R34 (P41), AND PI TURN.	GAZETTE LGKZNG29-2018- OCT REGION: ALL ROCEED TO UTRECHT,
12.22	1. PASSE STOPS, V 2. ON THI DUNDEE, LEAVING 3. ON THI MAGISTE 4. ENTRY WRITTEN BEFORE 5. WITHO ROUTE, A OF PASS SUPPLIEI 6. AT RA ACCOMM HOLD EL 7. RANK I OF ALL R PARTICU 8. THE VE LIABILITY 9. THE AL HAS BEE IT TRANS HAVING I OR AS A	VHICH SHALL EXCLUDE BUS ST E INBOUND TRIP TO DURBAN, P LADYSMITH, AND JOHANNESB THE MAGISTERIAL OF NQUTHU RETURN TRIP TO NQUTHU. RIAL DISTRICT OF NQUTHU. OR RANKING ON PRIVATE PRO IPERMISSION OF THE LANDLOR UPLIFTING THE OPERATING LIC UT HAVING ENTERED INTO AN AS CONTEMPLATED BY SECTION ENGERS ON SUCH ROUTE IS NO TO THE BOARD. NKS, WHETHER ON-STREET OF IODATED IN THE DEMARCATED SEWHERE AT DESIGNATED HOU PERMITS OR LETTERS OF AUTH ANKS IN MUNICIPAL ARREARS, LAR IN RESPECT OF INTER-PRO EHICLE MUST BE COVERED BY I INSURANCE. LOCATION OF ANY ROUTE OR N APPROVED AND ALLOCATED ISTRE THAT THE ROUTE OR POF BEEN APPROVED BASED ON ING	IETERMARITZBURG, EMPANGENI, NE JRG NO PASSENGERS MAY BE PICK UNTIL REACHING THE DESTINATION PASSENGERS MAY BE SET DOWN PERTY IS NOT PERMITTED WITHOU D, A COPY OF WHICH MUST BE SUPP ENCE AGREEMENT WITH THE OTHER OPEF N 88 (2) (B) OF ACT 22 OF 2000, PICKI DT PERMITTED. A COPY OF SUCH AG COFF-STREET, ONLY THE TAXIS THA AREA MAY OCCUPY THE RANK, EXC DING ARREARS. ORITY MUST BE PRODUCED WHEN UN IN PARTICULAR MAJOR TOWNS AND	EWCASTLE, VRYHEID, ED UP ON ROUTE FROM N RANK. UNTIL REACHING THE T THE PLIED TO THE BOARD RATORS ON A COMMON NG UP OR SETTING DOWN GREEMENT MUST BE T CAN BE ESS VEHICLES MUST UPLIFTING, IN RESPECT O CITIES AND IN LL AS PERSONAL TO THE CONDITION THAT VILL BE INVALID SHOULD ED CONFLICT DUE TO IT SUPPLIED TO THE BOARD,
12.23		QUTHU TAXI RANK TO POINT WI DOWN OF PASSENGERS EN RO	THIN THE PROVINCE OF KZN ONLY. DUTE.	NO PICKING UP OR
12.24			NI TAXI RANK ALONG MAIN ROAD (P3 KING UP AND SETTING DOWN PASS	

	<b>transport</b> Department:         Transport         Province of KwaZulu-Natal		GAZETTE LGKZNG29-2018- OCT REGION: ALL
1)	Application Number: APP0104862	2)	Gazette Number: LGKZNG29-2018-OCT
3)	Applicant: AC KHUMALO ID NO. 7010025970080 Association: NQUTHU DISTRICT PIONEERS TAXI ASSOC.	4)	<b>Applicant Address:</b> BOX 7188 NQUTHU KWAZULU-NATAL
5)	Existing Licence Holder: NOT APPLICABLE ID NO. NOT APPLICABLE	6)	3135 Existing Licence Holder Address: NOT APPLICABLE
7)	Type of application: NEW OPERATING LICENCE	8)	<b>Operating Licence Number:</b> LGKZN0203000318
9)	Vehicle Type: MINIBUS	10)	1 X 15 (SEATED) + 0 (STANDING)
11)	Region: UMZINYATHI		
12.5	<ol> <li>PASSENGERS MAY BE PICKED UP AND / OR SE STOPS, WHICH SHALL EXCLUDE BUS STOPS.</li> <li>ON THE INBOUND TRIP TO DURBAN, PIETERMA DUNDEE, LADYSMITH, AND JOHANNESBURG NO F LEAVING THE MAGISTERIAL OF NQUTHU UNTIL RI</li> <li>ON THE RETURN TRIP TO NQUTHU, NO PASSEN MAGISTERIAL DISTRICT OF NQUTHU.</li> <li>ENTRY OR RANKING ON PRIVATE PROPERTY IS WRITTENPERMISSION OF THE LANDLORD, A COP BEFORE UPLIFTING THE OPERATING LICENCE</li> <li>WITHOUT HAVING ENTERED INTO AN AGREEME ROUTE, AS CONTEMPLATED BY SECTION 88 (2) (E</li> <li>OF PASSENGERS ON SUCH ROUTE IS NOT PERMI SUPPLIED TO THE BOARD.</li> <li>AT RANKS, WHETHER ON-STREET OR OFF-STF ACCOMMODATED IN THE DEMARCATED AREA MA HOLD ELSEWHERE AT DESIGNATED HOLDING AR</li> <li>RANK PERMITS OR LETTERS OF AUTHORITY MI OF ALL RANKS IN MUNICIPAL ARREARS, IN PARTIC PARTICULAR IN RESPECT OF INTER-PROVINCIAL</li> <li>THE VEHICLE MUST BE COVERED BY MOTOR V LIABILITY INSURANCE.</li> <li>THE ALLOCATION OF ANY ROUTE OR PORTION HAS BEEN APPROVED AND ALLOCATED IN GOOD IT TRANSPIRE THAT THE ROUTE OR PORTION THI HAVING BEEN APPROVED BASED ON INCORRECT OR AS A RESULT OF AN ERROR. IN SUCH INSTAN TO THE BOARD FOR CORRECTION.</li> </ol>	RITZBL PASSEN EACHIN NGERS S NOT F Y OF W ENT WI 3) OF AC ITTED. A REET, C Y OCC REARS UST BE CULAR DESTIN EHICLE OF HE FAITH EREOF OR FA CE THE	IRG, EMPANGENI, NEWCASTLE, VRYHEID, IGERS MAY BE PICKED UP ON ROUTE FROM IG THE DESTINATION RANK. MAY BE SET DOWN UNTIL REACHING THE PERMITTED WITHOUT THE HICH MUST BE SUPPLIED TO THE BOARD TH THE OTHER OPERATORS ON A COMMON CT 22 OF 2000, PICKING UP OR SETTING DOWN A COPY OF SUCH AGREEMENT MUST BE UNLY THE TAXIS THAT CAN BE UPY THE RANK, EXCESS VEHICLES MUST PRODUCED WHEN UPLIFTING, IN RESPECT MAJOR TOWNS AND CITIES AND IN JATIONS. E INSURANCE AS WELL AS PERSONAL ROUTE IS SUBJECT TO THE CONDITION THAT AND SUCH ROUTE WILL BE INVALID SHOULD WILL, OR HAS CAUSED CONFLICT DUE TO IT LSE INFORMATION SUPPLIED TO THE BOARD, E OPERATING LICENCE MUST BE RETURNED
12.2	NZIMANDE MINE AND RETURN.		
12.3	THROUGH MELMOTH, RIGHT INTO R66 PASSING T INTO R102 TO NGINGINDLOVU AND PROCEED TO STANGER AND TO N2,RIGHT INTO R1020/N2 AND F UMNGENI ROAD (R102) SETTING DOWN AT DURB/ INTO SOLDIERS WAY, RIGHT INTO LEOPOLD STRE STREET,RIGHT INTO WARWICK AVENUE, INTO UN WARWICK AVENUE, RIGHT INTO ALICE STREET, L ROAD AND RETURN TO NQUTHU ALONG THE FOR FROM NQUTHU TAXI RANK INTO AND ALONG INTO	THROUG STANG PROCE AN STA EET, LE IIVERSI EFT IN WARD O AND A	GH ESHOWE, PROCEED ALONG R66,RIGHT ER ALONG R102,PASSING THROUGH ED DIRECT TO DURBAN INTO R102 INTO TION AND PROCEED ALONG UMNGENI ROAD FT INTO MARKET STREET,RIGHT INTO SMITH TY AVENUE TAXI RANK AND RETURN ALONG TO ALBERT STREET,RIGHT INTO UMNGENI ROUTE IN REVERSE. ALONG P54 TO BLOOD RIVER,INTO R34
	(P41),INTO R37,LEFT INTO N11 AND PROCEED TO ROBOT TURN LEFT AND RIGHT TO NEWCASTLE T FORWARD ROUTE IN REVERSE.		

		transport		GAZETTE
2		Department: Transport		GAZETTE LGKZNG29-2018- OCT
ALSIST.	ALLE SAUR	Province of KwaZulu-Natal		REGION: ALL
12.5		QUTHU TO EMONDLO TAXI RANK S R9 PICKING UP AND DROPPING RSE.		
12.6	NQUTHU	TO VRYHEID		
	R9,PROC VRYHEID VRYHEID	QUTHU INTO AND ALONG P54,TU EED ALONG MONDLO/GOBINSIM AND MELMOTH ROADS WHICH E AT THE FIRST ROBOT, TURN RIG HE FORWARD ROUTE IN REVERS	BI WHICH BECOMES R14 AND F BECOMES R43 AND PROCEED T GHT AND SHORT LEFT VRYHEID	PROCEED TO JUNCTION OF
12.7	NQUTHU	TO NKANDLA		
		QUTHU TAXI RANK INTO AND ALC IDLA TAXI RANK AND RETURN AL		
12.8	KWALINI	QUTHU TAXI RANK ALONG THE SA TURN LEFT INTO AND ALONG R3 ENI TAXI RANK AND RETURN THI	4, WHICH BECOMES MAIN ROAL	D AND PROCEED DIRECT TO
12.9	NQUTHU	TO DUNDEE		
		QUTHU TAXI RANK, INTO P36/2 IN TREET INTO DUNDEE TAXI RANK E.		
12.10		QUTHU TAXI RANK TO NONDWEN WARD ROUTE IN REVERSE.(PICK		
12.11		QUTHU TAXI RANK INTO AND ALC OYI QHUDENI AND RETURN TO N		
12.12		JGUSTINE'S SCHOOL INTO AND A IK AND RETURN ALONG THE FOF		AND PROCEED TO NQUTHU
12.13		LUTSHANA SUB RANK INTO AND WARD ROUTE IN RESERVE	ALONG R68 TO NQUTHU TAXI F	RANK AND RETURN ALONG
12.14		ATHI DAM SUB RANK INTO AND A	ALONG R68 TO NQUTHU TAXI R	ANK AND RETURN ALONG THE
12.15		ANDLWANA SUB RANK INTO AND TAXI RANK AND RETURN ALONG		
12.16		CEPHENI SUB TAXI RANK INTO AN		AND PROCEED TO NQUTHU
12.17		ABULULWANE SUB TAXI RANK IN NK AND RETURN.	TO AND ALONG D1297 INTO R6	8 AND PROCEED TO NQUTHU
12.18		AZAKAZI SUB TAXI RANK INTO A ID RETURN.	ND ALONG D1362, INTO R68 AN	ID PROCEED TO NQUTHU TAXI
12.19	FROM ME AND RET	BOKODWE TO NQUTHU INTO ANE TURN.	ALONG L1992, INTO R68 PROC	CEED TO NQUTHU TAXI RANK
12.20	FROM G	RACE SUB RANK TO MONDLO AL	ONG P411 AND RETURN.	
12.21		RACE SUB RANK TO DUNDEE, INT TORIA STREET, RIGHT INTO SMI	,	,
12.22		RACE SUB RANK TO KINGSLEY, II T INTO KINGSLEY, INTO AN APPR		

			<b>transport</b> Department: Transport Province of KwaZulu-Natal		GAZETTE LGKZNG29-2018- OCT REGION: ALL
1)	Ар	plication N	lumber: APP0104864	2)	Gazette Number: LGKZNG29-2018-OCT
3)	ĪD	<b>NO</b> . 73120	HADEBE 40294086 ESTCOURT DISTRICT TAXI ASSOCIATION	4)	Applicant Address: P.O BOX 1449 ESTCOURT 3310
5)		isting Lice NO. 52080	nce Holder: M VELA 75312086	6)	Existing Licence Holder Address: P O BOX 1449 ESTCOURT KWAZULU NATAL
					3310
7)	Туј	pe of appli	cation: DECEASED TRANSFER	8)	<b>Operating Licence Number:</b> LGKZN0303000461
9)	Ve	hicle Type	: MIDIBUS	10)	1 X 17 (SEATED) + 0 (STANDING)
11)	Re	gion: UTH	UKELA		
12.1		CORNFIE	_DS TO ESCOURT.		
		ALTERNA	TIVE ROUTE.		
	FROM APPROVED TAXI RANK IN CORNFIELDS ALONG D489 LEFT INTO R74, LEFT INTO R103, INTO LORNE STREET, INTO HARDING STREET, INTO ALEXANDRA STREET TO APPROVED TAXI RANK IN ALEXANDRA STREET AND RETURN ALONG THE FORWARD ROUTE IN REVERSE (SUBJECT TO RESTRICTION NUMBER 5, PICKING UP AND SETTING DOWN ENROUTE).				RA STREET TO APPROVED TAXI RANK IN D ROUTE IN REVERSE (SUBJECT TO
		ALTERNA	TIVE ROUTE.		
		STREET, RETURN A SETTING 1.BACON 2.NARRON 3.MASONI 4.MASONI	TURN INTO ALEXANDRA STREET INTO APF ALONG FORWARD ROUTE IN REVERSE. DOWN AND PICKING UP PASSENGERS.	PROV	TO R103, INTO LORNE STREET, INTO HARDING ED TAXI RANK IN ALEXANDRA STREET AND

			<b>transport</b> Department: Transport Province of KwaZulu-Natal		GAZETTE LGKZNG29-2018- OCT REGION: ALL
1)	Ар	plication N	lumber: APP0104880	2)	Gazette Number: LGKZNG29-2018-OCT
3)	١D	plicant: KS NO. 59120 sociation:		4)	Applicant Address: PO BOX 1397 VERULAM 4340
5)			nce Holder: NOT APPLICABLE APPLICABLE	6)	Existing Licence Holder Address: NOT APPLICABLE
7)	Ту	pe of appli	cation: NEW OPERATING LICENCE	8)	<b>Operating Licence Number:</b> LKNKZN0126976
9)	Ve	hicle Type	: MINIBUS TAXI	10)	1 X 9-16 (SEATED) + 0 (STANDING)
11)	Re	gion: GRE	ATER NORTH		
12.	12.1 AMAOTI TO VERULAM FROM AMAOTI (INNER CIRCLE POINTS) ZWELISHA INFORMAL RANK, MFEKA'S KRAAL, ON ROAD D44 ALONG D403 PASSING LANGALIBALELE SCHOOL, LEFT INTO MAIN ROAD 92, ALONG MR93 INTO KWAMASHU HIGHWAY, LEFT INTO THE ON-TAMP TO THE PROVINCIAL ROAD (R102), ALONG R102, RIGHT INTO WICKS STREET, TURN LEFT INTO TODD STREET, RIGHT INTO IRELAND STREET AND PROCEED TO AN APPROVED TAXI RANK ON IRELAND STREET AND RETURN.				ITO MAIN ROAD 92, ALONG MR93 INTO PROVINCIAL ROAD (R102), ALONG R102, EET, RIGHT INTO IRELAND STREET AND

			<b>transport</b> Department: Transport Province of KwaZulu-Natal		GAZETTE LGKZNG29-2018- OCT REGION: ALL
1)	Ар	plication N	lumber: APP0104891	2)	Gazette Number: LGKZNG29-2018-OCT
3)	ID	NO. 73120	HADEBE 40294086 ESTCOURT DISTRICT TAXI ASSOCIATION	4)	Applicant Address: P.O BOX 1449 ESTCOURT 3310
5)		isting Lice NO. 52080	nce Holder: M VELA 75312086	6)	Existing Licence Holder Address: 31 PENDY STREET LADYSMITH KWA-ZULU NATAL 3370
7)	7) Type of application: DECEASED TRANSFER AND NEW OPERATING LICENCE		8)	Operating Licence Number: LKNKZN0126196	
9)	Ve	hicle Type	: MINIBUS	10)	1 X 17 (SEATED) + 0 (STANDING)
11)	Re	gion: UTH	UKELA		
12.1		CORNFIEI	LDS TO ESCOURT.		
		ALTERNA	TIVE ROUTE.		
		LORNE ST ALEXAND RESTRICT	PROVED TAXI RANK IN CORNFIELDS ALON IREET, INTO HARDING STREET, INTO ALE RA STREET AND RETURN ALONG THE FO FION NUMBER 5, PICKING UP AND SETTING	XANDI RWAR	RA STREET TO APPROVED TAXI RANK IN D ROUTE IN REVERSE (SUBJECT TO
		ALTERNA	TIVE ROUTE.		
		STREET, RETURN A SETTING 1.BACON 2.NARRON 3.MASONI 4.MASONI	TURN INTO ALEXANDRA STREET INTO API ALONG FORWARD ROUTE IN REVERSE. DOWN AND PICKING UP PASSENGERS.	PROVI	O R103, INTO LORNE STREET, INTO HARDING ED TAXI RANK IN ALEXANDRA STREET AND NTO ALEXANDRA STREET INTO TAXI RANK.

			<b>transport</b> Department: Transport Province of KwaZulu-Natal		GAZETTE LGKZNG29-2018- OCT REGION: ALL
1)	Ар	plication N	lumber: APP0104897	2)	Gazette Number: LGKZNG29-2018-OCT
3)	ID	plicant: Do NO. 70072 sociation:		4)	Applicant Address: PO BOX 314 INCHANGA KWA ZULU NATAL 3670
5)			nce Holder: NOT APPLICABLE PPLICABLE	6)	Existing Licence Holder Address: NOT APPLICABLE
7)	Ту	be of appli	cation: NEW OPERATING LICENCE	8)	Operating Licence Number: NOTAVAILABLE
9)	Vel	hicle Type	: MINIBUS	10)	1 X 15 (SEATED) + 0 (STANDING)
11)	Re	gion: DUR	BAN WEST		
12.1		INTO P 24 PLAZA, LE RIGHT IN AVENUE, WHICH RA INTO LAN	5 LEFT INTO N3 AND PROCEED ALONG N3 EFT INTO BEREA ROAD NORTH, DROPPING TO MARKET ROAD RIGHT INTO SERVICE R RIGHT INTO LANCERS ROAD, LEFT INTO V ANK PERMITS HAVE BEEN ISSUED (500/289	5 TOW 5 PAS 0 OAD 1 VILLS 9, 600/ IE, LEI	SENGERS, BECOMING OLD DUTCH ROAD, BEHIND ENGLISH MARKET, JOIN UNIVERSITY ROAD AND RANK AT APPROVED RANKS FOR 0/609) AND RETURN FROM WILLS ROAD, LEFT FT INTO CANONGATE ROAD, RIGHT TO JOIN
12.2		PROCEEL		TURN	URN LEFT INTO P245, TURN RIGHT INTO P385, N LEFT INTO KELLY ROAD AND RANK OUTSIDE EDVILLE IN REVERSE.
12.3		FROM FR DRIVE TO	WARD CATO RIDGE ABATTOIR AND RANK	AT TH	
12.4		FROM FR CATO RID AROUND TOWARDS STREET, I RIGHT INT STREET A GREYTOV	GE DROPPING PASSENGERS, RIGHT INTO AT CAMPERDOWN MAGISTRATE COURT P S PIETERMARITZBURG. FROM THE N3 TUP RIGHT INTO EAST STREET, LEFT INTO PIE TO BERG STREET AND PROCEED TO THE ND RETURN INTO AND ALONG BERG STR	-3 / R O N3, F PROCE N LEF TERM TAXI F EET, F O ALO	2103 PASS RADNOR CALTEX FILLING STATION, RIGHT INTO P418, RIGHT INTO P1-3, TURN EED ALONG P1, REJOIN N3 AT UMLAAS ROAD FT INTO OLD GREYTOWN ROAD/ CHURCH MARITZ STREET, RIGHT INTO PINE STREET, RANK AT CORNER OF BERG AND RETIEF RIGHT INTO EAST STREET, LEFT INTO OLD DNG THE N3 TOWARDS CAMPERDOWN AND
12.5		4.1.FROM M13, LEFT TOWARDS RETURN / 4.2 FROM HILLCRES	TINTO KASSIER ROAD DROPPING PASSEN S HILLCREST, LEFT INTO INANDA ROAD (M ALONG THE SAME ROUTE TO FREDVILLE I FREDVILLE TAXI RANK, TURN LEFT INTO ST PASS DRUMMOND, BOTHA'S HILL DROF TO HILLCREST TAXI RANK AND RETURN A	NGER 133), R N RE\ P1-3 F PING	RIGHT INTO HILLCREST TAXI RANK AND VERSE. PROCEED ALONG P1-3/ R103 TOWARDS PASSENGERS LEFT INTO INANDA ROAD,
12.6		TURN LEF KLOOF DF ANDERSC	T INTO P245, LEFT INTO N3, LEFT INTO M ROPPING PASSENGERS PASS FIELDS HILL	13, PA _ LEF1	OVILLE TAXI RANK, TURN RIGHT INTO P1-3, ASS EMBERTON GILLITS, MAYTIME STORES, T INTO OLD MAIN ROAD, RIGHT INTO ND RETURN ALONG THE SAME ROUTE TO

		<b>transport</b> Department: Transport <b>Province of KwaZulu-Natal</b>			GAZETTE LGKZNG29-2018- OCT REGION: ALL
	A 11 (1		-	<b>0</b> " <b>N I I O</b>	
1)		Number: APP0104900	2)	Gazette Number: LG	KZNG29-2018-OC1
3)	ID NO. 5404	A NKABINDE 060791083 : DUNDEE TRANSPORT ASSOCIATION	4)	Applicant Address: P.O BOX 16848 WASBANK 2920	
5)	Existing Lic ID NO. 83112	ence Holder: QINISELANI NKABINDE 245364081	6)	Existing Licence Hol P .O BOX 1264 DUNDEE KWAZULU-NATAL 3000	der Address:
7)	Type of app	lication: NORMAL TRANSFER	8)	Operating Licence N LGKZN0203000386	umber:
9)	Vehicle Type	e: MINIBUS	10)	1 X 14 (SEATED) + 0	(STANDING)
11)	Region: UM	ZINYATHI			
12.1	DUNDEE	TO NQUTU			
	RIGHT IN TURN RIG INTO P36 THE FOR CONDITI THE PICH STRICTL NQUTHU THE ROL APPLICA	JNDEE TAXI RANK TURN RIGHT INTO SMIT ITO VICTORIA STREET (R68), PROCEED AL GHT INTO R68 FOLLOW R68 TO NQUTHU, T 6/2, PROCEED ALONG P36/2 TURN LEFT IN WARD ROUTE IN REVERSE. ONS / RESTRICTIONS KING UP AND SETTING DOWN OF PASSEN Y AND IN ACCORDANCE WITH AGREEMEN TAXI ASSOCIATION DATED 2006. 01. 03. JTE MAY ONLY BE ALLOCATED TO THOSE TION HAVE BEEN MADE AND APPROVED E	ONG \ TURN F FO NQ GERS T BET MEMB	/ICTORIA STREET (R6 RIGHT AT NQUTHU (R UTU TAXI RANK, OFFI ON THIS ROUTE MUS WEEN DUNDEE TAXI / ERS AND VEHICLE FC	38), FOLLOW R68/R33, 68/P54), ACROSS P54 LOAD, LOAD AND ALONG T BE CONDUCTED ASSOCIATION AND
12.2	ALTERAN FROM DU RIGHT IN KARL LA R621 PR TURN RI LOAD AN CONDITI ASSOCIA ALTERNA FROM DU RIGHT IN BROWNI PROCEE	JNDEE TAXI RANK TURN RIGHT INTO SMIT ITO VICTORIA STREET (R68), PROCEED AL NDMAN STREET, PROCEED ALONG KARL L OCEED ALONG R621 TO HATTINGSPRUIT, GHT INTO P38, PROCEED ALONG P38 TO A ID RETURN ALONG THE FORWARD ROUTE ONS: NO PICK UP ALLOWED AT ANNIVILLE ATION.	ONG \ ANDM FOLLC NNIE\ IN RE AS PE H STR ONG \ STRE ARG	/ICTORIA STREET (Re IAN STREET, FOLLOW W R621 TO DANNHAU /ILLE, KWAMDAKANE VERSE. ER THE INSTRUCTION EET, PROCEED ALON /ICTORIA STREET (Re ET, TURN RIGHT INTO YLL STREET, PROCEE	38), TURN RIGHT INTO V R68 TURN RIGHT INTO JSER, FOLLOW R621, TAXI RANK, OFFLOAD, OF DUNDEE TAXI OF DUNDEE TAXI S8), TURN LEFT INTO O UNION STREET, ED ALONG ARGYLL

GAZETTE

LGKZNG29-2018-

ОСТ

ALISINGE SUM

transport Department:

Transport Province of KwaZulu-Natal

LEASING CONTRACTOR	Province of KwaZulu-Natal	REGION: ALL
12.3	DUNDEE TO GERMISTON	
	ALTERNATIVE 1 FROM DUNDEE TAXI RANK TURN RIGHT INTO SMITH STREET, TURN RIGHT INTO VICTORIA STREET (R68), PROCEED ALON RIGHT INTO KARL LANDMAN STREET, PROCEED ALONG KARL LANDM TURN RIGHT INTO R621, FOLLOW TO N11 TO HATTINGSPRUIT, FOLLO FOLLOW R621 TO N11, TURN RIGHT INTO N11, FOLLOW N11 TO NEWC NEWCASTLE TURN LEFT INTO R34 TOWARD (MEMEL), PROCEED ALO TO VREDE, FOLLOW R34 TO CORNELIA (R103), FOLLOW R103, FOLLO ALONG R103 AND TURN RIGHT INTO N3, FOLLOW N3 TO HEIDELBERG VOSLOORUS, PROCEED WITH N3 OFF RAMP INTO BARRY MARAIS RC BOKSBURG/VOSLOORUS TAXI RANK PROCEED ALONG BARRY MARA INTO N3, PROCEED WITH N3, TO N17 OFF RAMP INTO OLIVIER ROAD GERMISTON RAILWAY STATION TAXI RANK, OFFLOAD, LOAD AND RE ROUTE IN REVERSE.	IG VICTORIA STREET (R68), TURN MAN STREET (R68), FOLLOW R68, DW R621 TO DANNHAUSER, CASTLE, PROCEED THOUGH ING R34 TO MEMEL, FOLLOW R34 DW R103 TO VILLIERS, PROCEED G, PROCEED AND ALONG N3 TO DAD (R21/MET43), PROCEED TO IS ROAD (R21/MET 43) ON RAMP, (M53), PROCEED WITH M53 TO
	ALTERNATIVE FROM DUNDEE TAXI RANK PROCEED AS PER ROUTE 1 BYPASS NEWCASTLE AND PROCEED ALONG N11 TO VOLKSRUS INTO ALONG LAINGSNEK STREET, TURN LEFT INTO JOUBERT STREET, PRO TURN RIGHT INTO DAN PIENAAR STREET (R543), PROCEED ALONG D RIGHT INTO R23, FOLLOW R23 TO STANDERTON (BOTHA STREET), PF TURN LEFT INTO LOMBAARD STREET, PROCEED ALONG LOMBAARD STREET, PROCEED ALONG KROG STREET, EXIT STANDERTON ON R2 GREYLINGSTAD, FOLLOW R23 PAST BALFOUR, FOLLOW R23 TO HEID RIGHT INTO N3 TOWARDS JOHANNESBURG, FOLLOW N3 TO VOSLOO RAMP INTO BARRY MARAIS ROAD (R21/MET43), PROCEED TO BOKSB PROCEED ALONG BARRY MARAIS ROAD (R21/MET 43), ONRAMP INTO INTERCHANGE, PROCEED WITH N3 RIGHT TO GERMISTON (N17 EAST INTO OLIVIER ROAD (M53), PROCEED WITH M53 TO GERMISTON RAIL OFFLOAD, LOAD AND RETURN ALONG THE FORWARD ROUTE IN REV	D LAINGSNEK STREET, PROCEED OCEED ALONG JOUBERT STREET, DAN PIENAAR STREET, TURN ROCEED ALONG BOTHA STREET, STREET, TURN LEFT INTO KROG 23, FOLLOW R23 PAST DELBERG, AT HEIDELBERG TURN DRUS, PROCEED WITH N3 OFF URG/VOKSLOORUS TAXI RANK, D N3, PROCEED WITH N3 TO N17 T), PROCEED WITH N17 OFF RAMP WAY STATION TAXI RANK,
12.4	DUNDEE TO POMEROY (VIA HELPMEKAAR)	
	FROM DUNDEE TAXI RANK TURN RIGHT INTO SMITH STREET, PROCE RIGHT INTO VICTORIA STREET (R68), PROCEED ALONG VICTORIA STI (R33), PROCEED ALONG WILSON STREET, FOLLOW R33 TO HELPMEK TURN INTO SHEPSTONE STREET, PROCEED ALONG SHEPSTONE STF TAXI RANK AND RETURN ALONG THE FORWARD ROUTE IN REVERSE	REET, LEFT INTO WILSON STREET AAR, FOLLOW R33 TO POMEROY, REET, TURN LEFT INTO POMEROY
12.5	DUNDEE TO DANNHAUSER	
	FROM DUNDEE TAXI RANK TURN RIGHT INTO SMITH STREET, PROCE RIGHT INTO VICTORIA STREET (R68), PROCEED ALONG VICTORIA STI LANDMAN, PROCEED ALONG KARL LANDMAN STREET, FOLLOW R68 PROCEED ALONG R621 TO HATTINGSPRUIT, FOLLOW R621 TO DANNI INTO DANNHAUSER, TURN LEFT INTO MAIN STREET (R204) AND PROC RANK, OFF LOAD AND RETURN ALONG THE FORWARD ROUTE IN REV	REET (R68), TURN INTO KARL TURN RIGHT INTO R621, HAUSER, ACROSS THE BRIDGE CEED TO DANNHAUSER TAXI
12.6	DUNDEE TO LADYSMITH	
	FROM DUNDEE TAXI RANK TURN RIGHT INTO SMITH STREET, PROCE RIGHT INTO VICTORIA STREET (R68), PROCEED ALONG VICTORIA STI KARL LANDMAN STREET, PROCEED ALONG KARL LANDMAN STREET, ALONG R614, TURN LEFT INTO R602, PROCEED ALONG R602, TURN L LADYSMITH, PROCEED ALONG N11 STRAIGHT TO NEWCASTLE ROAD ROAD, TURN LEFT INTO WILLIS STREET, PROCEED WILLIS STREET, T TAXI RANK, OFFLOAD ONLY. PROCEED ALONG ILLING STREET, TURN TURN LEFT INTO CROWSHAW ROAD, PROCEED ALONG CROWSHAW ROAD, PROCEED ALONG LYELL ROAD, AND TURN LEFT INTO LADYSM AND RETURN ALONG THE FORWARD ROUTE IN REVERSE.	REET (R68), TURN RIGHT INTO , TURN LEFT INTO R614, PROCEED EFT INTO N11, FOLLOW N11 TO , PROCEED ALONG NEWCASTLE TURN RIGHT INTO ILLING STREET I RIGHT INTO ALFRED STREET, ROAD, STRAIGHT INTO LYELL

		transport		GAZETTE
		Transport		LGKZNG29-2018- OCT
STATISTIC .	ANE SAUN	Province of KwaZulu-Nata	1	REGION: ALL
12.7	DUNDEE	TO SITHEMBILE TOWNSHIP	P, GLENCOE	
	RIGHT IN KARL LAI ALONG R	ITO VICTORIA STREET (R68 NDMAN STREET, PROCEED R614 INTO GLENCOE, TURN	GHT INTO SMITH STREET, PROCEED AL ), PROCEED ALONG VICTORIA STREET ALONG KARL LANDMAN STREET, TURI LEFT INTO BIGGAR STREET OR UITHO LOAD AND RETURN ALONG THE FORW	(R68), TURN RIGHT INTO N LEFT INTO R614, PROCEED EK STREET, ACROSS MAIN
12.8	DUNDEE	TO NKANDLA		
	RIGHT IN TURN RIC PROCEE	ITO VICTORIA STREET (R68 GHT INTO R68 FOLLOW R68	GHT INTO SMITH STREET, PROCEED AI ), PROCEED ALONG VICTORIA STREET 3 TO NQUTHU, TURN RIGHT AT NQUTHU A TAXI RANK, OFFLOAD, LOAD, AND RE	(R68), FOLLOW R68/R33, I (R68), RIGHT INTO P50/3,
12.9	DUNDEE	TO JOHANNESBURG:		
	AT HEIDE OFFRAM WITH EN RIGHT IN RISSIK S TURN LE RETURN ALTERNA HEIDELB JOHANNI PROCEE NUGGET (M9), TUF NOORD S ALONG F	ELBERG, FOLLOW N3 TO JC P INTO SIEMERT ROAD (M3 D STREET OFFRAMP INTO ITO NUGGET STREET, TURI TREET (M9), TURN RIGHT IN FT INTO NOORD STREET (J ALONG THE FORWARD RO ATIVE ROUTE 2: FROM DUN ERG. AT HEIDELBERG TUR ESBURG, TURN RIGHT INTO D WITH SIEMERT ROAD, IN STREET, TURN RIGHT INTO RN RIGHT INTO DE VILLIERS STREET (JOHANNESBURG F ORWARD ROUTE REVERSE	DEE TAXI RANK PROCEED AS PER ROUN N RIGHT INTO N3 TOWARDS JOHANNES M2, PROCEED WITH M2 OFFRAMP INT TO END STREET, INTO ANDERSON STR COMMISSIONER STREET (R24), TURN S STREET, TURN LEFT WANDERERS ST RAILWAY STATION TAXI RANK), OFFLOA	PROCEED WITH M2 TO END STREET, PROCEED NDERSON STREET, TURN R24), TURN RIGHT INTO NTO WANDERERS STREET, OFFLOAD, LOAD AND JTE ABOVE UP TO N3 AT SBURG, FOLLOW N3 TO TO SIEMERT ROAD (M31), EET, TURN RIGHT INTO RIGHT INTO RISSIK STREET REET, TURN LEFT INTO
12.10	FROM DU RIGHT IN KARL LAI R614, TU R602 TO TURN LE BYPASSI WITH N3 STREET, STREET, INTO PIN NEW GRI INTO MAS STREET, NO1 (CHI RIGHT IN	ITO VICTORIA STREET (R68 NDMAN STREET, PROCEED RN LEFT INTO R602, FOLLC ELANDSLAAGTE, PROCEED FT INTO P32, TURN RIGHT I NG COLENSO, TURN LEFT I TO PIETERMARITZBURG, T TURN LEFT INTO MASUKW , TURN RIGHT INTO BOSHC E STREET TO CHURCH STF EYTOWN ROAD LEFT INTO SUKWANA (EAST STREET), LEFT INTO PIET- MARITZ S URCH / PINE) (KPC0031), AN ITO BERG STREET, RIGHT I	GHT INTO SMITH STREET, PROCEED AL ), PROCEED ALONG VICTORIA STREET ) ALONG KARL LANDMAN, TURN LEFT IN ) WR602 TO WASBANK, FOLLOW R602 T ) ALONG R602, TURN LEFT INTO N11, FO ) ALONG R602, TURN LEFT INTO N11, FO ) TO P325, PROCEED TO P544, PROCEE INTO R103, PROCEED TO FRERE, TURN "URN RIGHT AT BHAMBATHA (GREYTOW 'ANA (EAST STREET), TURN RIGHT INTO ) FF STREET, TURN LEFT INTO PIET-MAP REET TERMINAL NO1 (CHURCH/ PINE) (I BHAMBATHA (GREYTOWN ROAD) INTO RIGHT INTO JABU NDLOVU (LOOP) STR TREET, LEFT INTO PINE STREET, TO CH INTO EAST STREET, LEFT INTO CHURCH ALONG THE REMAINDER OF THE FORW.	(R68), TURN RIGHT INTO NTO R614, PROCEED ALONG O WESSESNEK, FOLLOW OLLOW N11 TO LADYSMITH, ED TO COLENSO, I LEFT INTO N3, PROCEED VN ROAD) INTO CHURCH O JABU NDLOVU (LOOP RITZ STREET, TURN LEFT (PC0031). CHURCH STREET, LEFT EEET, RIGHT INTO BOSHOFF HURCH STREET TERMINAL FT INTO WEST STREET, I STREET BECOMING OLD
12.11	DUNDEE	TO PEACEVALE/FORESTD	ALE	
	RIGHT IN HAJEE JA HAJEE JA COMMER PROCEE	ITO VICTORIA STREET (R68 AMAL STREET, AND TURN F AMAL STREET INTO FORES RCIAL STREET, PROCEED A	GHT INTO SMITH STREET, PROCEED AI ), TURN RIGHT INTO HAJEE JAMAL STR RIGHT INTO PEACEVALE, OFFLOAD AND TDALE, OFFLOAD, LOAD. FROM FORES LONG COMMERCIAL STREET STRAIGH , TURN RIGHT INTO VICTORIA STREET ( LEFT INTO TAXI RANK.	EET, PROCEED ALONG ) LOAD. PROCEED WITH TDALE TURN RIGHT INTO T INTO WILSON STREET,

		<b>transport</b> Department: Transport Province of KwaZulu-Natal		GAZETTE LGKZNG29-2018- OCT REGION: ALL
12.12	FROM DI LEFT INT BROWNIN INTO UNI PICK N P	CEVALE / FORESTDALE. UNDEE TAXI RANK TURN RIGHT II O VICTORIA STREET (R68), TURN NG STREET STRAIGHT INTO MPAT ON STREET, PROCEED ALONG UI AY CENTRE, OFFLOAD, LOAD. PR SFIELD STREET TO SPAR, OFFLO	LEFT INTO BROWNING STREE TI ROAD, OFFLOAD, LOAD. FRO NION STREET, TURN LEFT INTO OCEED ALONG KARL LANDMA	ET, AND PROCEED ALONG OM MPATI ROAD TURN RIGHT O KARL LANDMAN STREET TO
12.13	FROM DL RIGHT IN TURN RIC R68 UP T LEFT TOV ROAD, TU FORWAR	TO EMPANGENI JNDEE TAXI RANK TURN RIGHT IN TO VICTORIA STREET (R68), PRO GHT INTO R68, FOLLOW R68 TO N O R34, TURN RIGHT INTO R34, FC WARDS EMPANGENI (R34), PROCI JRN RIGHT INTO WEIGHTMAN STI D ROUTE IN REVERSE.	CEED ALONG VICTORIA STREE QUTHU, PROCEED ALONG R68 LLOW R34 TO MELMOTH, FOLI EED ALONG R34 TO EMPANGE	ET (R68), FOLLOW R68/R33, 3 TO BABANANGO, FOLLOW LOW R34 TO NKWALENI, TURN NI, STRAIGHT INTO MAIN
	LEFT INT VRYHEID INTO R66 TO R34, F (R34), PR	JNDEE TAXI RANK TURN RIGHT IN O VICTORIA STREET (R68), PROC , TURN RIGHT INTO VRYHEID BYF 5, AND PROCEED TO ULUNDI TAX FOLLOW R34 TO MELMOTH, FOLL COCEED ALONG R34 TO EMPANGE MAN STREET TAXI RANK, OFFLOA	EED ALONG VICTORIA STREE PASS (R34) PROCEED ALONG F I RANK, OFFLOAD ONLY. FROM OW R34 TO NKWALENI, TURN I ENI STRAIGHT INTO MAIN ROAI	T (R68), FOLLOW R68/R33 TO R34 TOWARDS ULUNDI (R34), M ULUNDI TAXI RANK RETURN LEFT TOWARDS EMPANGENI D, TURN RIGHT INTO
12.14	FROM DL ALONG N STREET I MAIN RO. PROCEEI WITH J. S DUTCH R ONLY AT ROAD, TL AND RET REVERSE ALTERN FROM DL FERRY, F PROCEEI	TO DURBAN ALTERNATIVE ROUT JNDEE TAXI RANK FOLLOW ROUT J3 OFF RAMP INTO M13, PROCEED PINETOWN, AND OFFLOAD ONLY. AD M31, PROCEED WITH OLD MAI D WITH STAPPLETON ROAD (M5), 3. MARWICK HIGHWAY (M13) ONR. COAD (M13), PROCEED WITH OLD YMCA. PROCEED WITH ALICE ST JRN LEFT INTO CRABBLE STREET JRN LEFT INTO CRABBLE STREET URN AS PER RETURN ROUTE BEI E. ATIVE ROUTE JNDEE TAXI RANK FOLLOW THE S PROCEED TO KEATS DRIFT, PROC D TO PIETERMARITZBURG, ENTEI WN ROAD TO ONRAMP TO N3, PR	E UP TO THE N3, PROCEED W WITH OLD MAIN ROAD (M31), PROCEED WITH MOODLE STF N ROAD, TURN RIGHT INTO ST TURN LEFT INTO J. S. MARWIG AMP, INTO N3, PROCEED WITH DUTCH ROAD STRAIGHT INTO REET (M4) TURN LEFT INTO AL TURN LEFT INTO OSBORNE S OW AND THE REMAINDER OF AME ROUTE UP TO POMEROY EED TO GREYTOWN, PROCEE RING ALONG NEW GREYTOWN	TURN RIGHT INTO MOODLE REET, TURN RIGHT INTO OLD TAPPLETON ROAD (M5) CK HIGHWAY (M13), PROCEED I N3 OFFRAMP INTO OLD ALICE STREET, OFFLOAD BERT STREET, THEN UMGENI STREET, OFFLOAD AND LOAD THE FORWARD ROUTE IN Y, PROCEED TO TUGELA ED TO NEW HANOVER, AND I ROAD, PROCEED WITH NEW
	N3- OFF F TURN RIC TURN RIC STAPPLE HIGHWAY OFFRAMI STREET, STREET, STREET THE REM CONDITIC JOURNEY DUNDEE RETURN AVENUE	RAMP INTO M13, LEFT INTO OLD M GHT INTO MODDLE STREET PINET GHT INTO OLD MAID ROAD (M31), TON ROAD (M5) PROCEED WITH Y (M13), PROCEED WITH J. S. MAF P INTO OLD DUTCH ROAD (M13), F OFFLOAD ONLY AT YMCA. PROCI THEN INTO UMGENI ROAD, TURN TO OSBORNE TAXI RANK, OFFLO/ IAINDER OF THE FORWARD ROUT ONS/RESTRICTIONS NO PICKING Y, NO SETTING DOWN OF PASSEN AND DURBAN. ROUTE FROM DURBAN TO DUND JOIN EPSON ROAD, UMGENI ROA N FREEWAY (N3) AND PROCEED /	AAIN ROAD (M31), PROCEED W OWN, OFFLOAD ONLY. PROCE PROCEED WITH OLD MAIN RO STAPPLETON ROAD (M5), TUR WICK HIGHWAY (M13), INTO N PROCEED WITH OLD DUTCH R EED WITH ALICE STREET (M4) LEFT INTO CRABBLE STREET AD AND LOAD AND RETURN AS TE IN REVERSE. JP OF PASSENGERS IS ALLOW IGERS IS PERMITTED ON THE EE FROM OSBOURNE STREET D INTO LEOPOLD STREET, CA	VITH OLD MAIN ROAD (M31), EED WITH MOODLE STREET, AD M31, TURN RIGHT INTO N LEFT INTO J. S. MARWICK I3, PROCEED WITH N3 OAD STRAIGHT INTO ALICE TURN LEFT INTO ALBERT TURN LEFT INTO OSBORNE S PER RETURN ROUTE AND VED ON THE FORWARD RETURN JOURNEY BETWEEN TAXI RANK INTO FIRST NONGATE ROAD, INTO THE

		<b>transport</b> Department: Transport Province of KwaZulu-Nata	1	GAZETTE LGKZNG29-2018- OCT REGION: ALL
12.15	DUNDEE	TO SIBONGILE TOWNSHIP		
	PROCEE	D ALONG SMITH STREET, T L STREET, AND PROCEED	GHT INTO SMITH STREET, PROCEED ALC URN RIGHT INTO VICTORIA STREET (R68 ALONG CORNHILL STREET STRAIGHT IN RWARD ROUTE IN REVERSE.	3), TURN LEFT INTO
12.16	2. DUNDE	EE TO RORKE'S DRIFT (VIA	BON DOU/DE WAAL).	
	RIGHT IN WILSON BON DOU	TO VICTORIA STREET (R68 STREET (R33), PROCEED A	IGHT INTO SMITH STREET, PROCEED ALO ), PROCEED ALONG VICTORIA STREET (F LONG WILSON STREET, FOLLOW R33, TL O RORKE DRIFT, SHIYANE MISSION, OFF EVERSAL.	R68), TURN LEFT INTO JRN LEFT INTO P190 (VIA
	3. DUND	EE - POMEROY (VIA HELPM	IEKAAR).	
	RIGHT IN (R33), PR TURN IN	TO VICTORIA STREET (R68 COCEED ALONG WILSON ST TO SHEPSTONE STREET, PI	IGHT INTO SMITH STREET, PROCEED AL ), PROCEED ALONG VICTORIA STREET, L 'REET, FOLLOW R33 TO HELPMEKAAR, F ROCEED ALONG SHEPSTONE STREET, T IE FORWARD ROUTE IN REVERSE.	EFT INTO WILSON STREET OLLOW R33 TO POMEROY,
12.17	DUNDEE	TO WASBANK		
	INTO VIC ALONG P	TORIA STREET (R68), PROC 233-2 TO WASBANK, PROCE	ITO SMITH STREET, PROCEED ALONG SI CEED ALONG VICTORIA STREET (R68), FO ED ALONG P33-2, TURN LEFT INTO STAT RN ALONG THE FORWARD ROUTE IN RE\	DLLOW P33-2, PROCEED ION STREET, WASBANK
12.18	DUNDEE	TO VRYHEID		
	LEFT INT 3) TO VR OFFLOAL CHURCH RANK, AN CRESCEL AND RET	O VICTORIA STREET (R68), YHEID TOWN STRAIGHT IN O ONLY. FROM VRYHEID TA STREET STRAIGHT INTO S ND OFFLOAD ONLY. FROM F NT, PROCEED INTO CHURC	GHT INTO SMITH STREET, PROCEED ALC PROCEED WITH R68/33 BECOMING R33, TO CHURCH STREET, TURN RIGHT INTO XI RANK TURN LEFT INTO CHURCH STRE TRETCH CRESCENT, TURN LEFT INTO R RAILWAY STATION TAXI RANK TURN RIGI CH STREET, TURN RIGHT INTO VRYHEID EET, INTO R33 AND PROCEED ALONG TH	PROCEED WITH R33(P34- VRYHEID TAXI RANK, EET, PROCEED ALONG AILWAY STATION TAXI HT INTO STRECH FAXI RANK, LOAD ONLY
12.19	DUNDEE	TO DUNDEE HOSPITAL		
	PROCEE	D ALONG SMITH STREET, T	GHT INTO SMITH STREET, PROCEED ALC TURN RIGHT INTO VICTORIA STREET (R68 STRAIGHT INTO DUNDEE HOSPITAL, OFF RSE.	3), TURN LEFT INTO
12.20	DUNDEE	TO STRATHMORE PARK		
	<b>RIGHT IN</b>		GHT INTO SMITH STREET, PROCEED ALC ), AND TURN RIGHT INTO STRATHMORE, IN REVERSE.	
12.21	DUNDEE	TO NEWCASTLE		
	RIGHT IN KARL LAI PROCEE TURN RIG STREET) TERMINU	TO VICTORIA STREET (R68 NDMAN STREET, PROCEED D ALONG R621 TO HATTING GHT INTO N11, FOLLOW N1 <sup>7</sup> , PROCEED ALONG ALLEN S	GHT INTO SMITH STREET, PROCEED ALC ), PROCEED ALONG VICTORIA STREET (F ALONG KARL LANDMAN, FOLLOW R68 T GSPRUIT, FOLLOW R621 TO DANNHAUSE 1 TO NEWCASTLE OFF RAMP, LEFT TO N STREET TURN LEFT INTO TERMINUS STF TO NEWCASTLE TAXI RANK, OFFLOAD, L	R68), TURN RIGHT INTO URN RIGHT INTO R621 R, FOLLOW R621 TO N11, IEWCASTLE (ALLEN REET, PROCEED ALONG

			<b>transport</b> Department: Transport <b>Province of KwaZulu-Natal</b>		GAZETTE LGKZNG29-2018- OCT REGION: ALL
1)	Ар	plication I	Number: APP0104903	2)	Gazette Number: LGKZNG29-2018-OCT
3)	ID		BHENGU 205703082 MOLWENI WYEBANK TAXI ASSOCIATION	4)	Applicant Address: P O BOX 1020 HILLCREST PINETOWN KWA-ZULU NATAL 3650
5)			ence Holder: MJ MSOMI 025835088	6)	Existing Licence Holder Address: 90270 INANDA ROAD HILLCREST KWAZULU NATALBR 3650
7)	Ту	pe of appl	ication: NORMAL TRANSFER	8)	<b>Operating Licence Number:</b> LGKZN1503001715
9)	Ve	hicle Type	: MINIBUS	10)	1 X 15 (SEATED) + 0 (STANDING)
11)	Re	gion: DUR	RBAN WEST		
12.1		MOLWEN	NI TO HILLCREST.		
		PROCEE	DLWENI TAXI RANK TURN RIGHT TO INANE D TO A TAXI STOP NEAR BUS TOYOTA AN ST TAXI RANK AND RETURN TO MOLWENI	D THE	
12.2	2	MOLWEN	NI TO WATERFALL.		
		FROM MOLWENI TAXI RANK, TURN RIGHT TO INANDA ROAD AND TURN LEFT TO LINK RD AND THEN TURN RIGHT TO ROCK ROAD AND THEN TURN RIGHT INTO INANDA ROAD AND DRIVE INTO WATERFALL TAXI RANK AND THEN BACK TO MOLWENI TAXI RANK ALONG THE SAME ROUTE.			
12.3	3	MOLWEN	NI TO DURBAN AND RETURN		
	FROM MOLWENI TAXI RANK TURN RIGHT TO INANDA ROAD, LEFT OLD MAIN ROAD THEN TURN LEFT INTO M13 AND LEFT INTO N3 AT PARADISE VALLEY AND PROCEED INTO DURBAN, TURN LEFT INTO BEREA ROAD NORTH, INTO OLD DUTCH ROAD, TURN RIGHT INTO MARKET ROAD, RIGHT INTO UNIVERSITY AVENUE, RIGHT TO LANCERS ROAD, RIGHT INTO WILLS ROAD PROCEED INTO THE ALLOCATED TAXI RANK.			PROCEED INTO DURBAN, TURN LEFT INTO GHT INTO MARKET ROAD, RIGHT INTO	
		RETURN			
		STREET,	ILLS ROAD TAXI RANK, RIGHT INTO WARV LEFT INTO RUSSEL STREET AND PROCEE TO MOLWENI TAXI RANK ALONG THE SAM	D DIR	AVENUE / MARKET ROAD, LEFT INTO WEST RECTLY TO THE WESTERN FREEWAY (N3) AND UTE IN THE OPPOSITE DIRECTION.
12.4	ŀ	WYEBAN	IK TO NEW GERMANY - PINETOWN AND RE	ETURN	N
		TURN RIG ROAD, TH SHEPSTC INTO ESC RIGHT IN RIGHT IN OPPENHE BEVISS R HENWOO STREET, RIGHT IN ON MOOI	GHT INTO HILLTOP ROAD, TURN RIGHT INT HEN CROSS INTO SANDER ROAD AND TUR ONE ROAD, RIGHT INTO BLASE ROAD AND COM ROAD, LEFT VALLEY VIEW ROAD, RIG TO OTTO VOLEK ROAD, THEN PROCEED O TO ESCOM ROAD, LEFT INTO SUFFERT ST EIMER STREET, LEFT INTO DEVON ROAD F ROAD, LEFT INTO CHERRY ROAD, LEFT INT DO ROAD TO REJOIN CHERRY ROAD, LEFT RIGHT INTO HALIFAX ROAD TO REJOIN CF	TO WY RN LEF TURN TURN TO N ST/ REET RIGHT TO HEI INTO ROMP AD, LE EN JO	CHERRY ROAD, LEFT INTO CROMPTON TON STREET ALONG CROMPTON STREET, EFT INTO GLENUGIE ROAD, THEN PROCEED DIN ANDERSON ROAD AND RANK AT

		ansport	GAZETTE
Sh.		partment: Insport	LGKZNG29-2018- OCT
- Linger		ovince of KwaZulu-Natal	REGION: ALL
12.5	WYEBANK TO	PINETOWN AND RETURN	
	AVENUE AND ALOE AVENU WYEBANK RC INTO UMUNG WYBANK ROA CRESCENT A BOHMER ROA GLENUGIE RC	EBANK TAXI RANK TURN LEFT TO CIRCLE DRIVE, PROCEED AN TURN LEFT INTO DAISY LANE AND TURN RIGHT INTO ALMOND E AND LEFT INTO CHERRY ROAD,AND TURN RIGHT INTO CIRCL DAD AND TURN RIGHT INTO THUTHUKA DRIVE AND LEFT INTO V A ROAD,LEFT UMUNGA ROAD RIGHT MDONI CRESCENT, LEFT L AD THEN TURN LEFT INTO GLAMIS ROAD AND TURN RIGHT INTO ND RIGHT INTO GLAMIS ROAD THEN TURN RIGHT INTO BOSSE AD CROSS INTO HIGH STREET,TURN RIGHT INTO CAMPBELL RO DAD AND TURN RIGHT INTO KINGS ROAD AND LEFT INTO ANDE ROAD TAXI RANK AND RETURN BY THE SAME ROUTE TO WYBAN	AVENUE AND RIGHT INTO LE DRIVE AND RIGHT INTO VYEBANK ROAD, RIGHT JMUNGA ROAD, RIGHT O GORDON PIRRIE STREET AND RIGHT INTO DAD WHICH BECOMES RSON ROAD INTO
	CRESCENT A THUTHUKA D BOSSE STREI MANORS ROA CRESCENT A AND LEFT INT ROAD AND LE	BANK TAXI RANK TURN LEFT INTO UMUNGA ROAD, THEN TURN ND TURN LEFT INTO UMUNGA ROAD AND LEFT INTO WYBANK F RIVE AND LEFT INTO WYBANK ROAD, THEN LEFT INTO GLAMIS F ET, RIGHT INTO BOHMER ROAD THEN CROSS INTO HIGH SREET AD AND RIGHT INTO DOONE ROAD, LEFT INTO BEARE DRIVE, CR ND RIGHT INTO FERNLEIGH ROAD LEFT INTO TYRONE SPY, RIG TO MANORS ROAD, TURN RIGHT INTO GLENUGIE ROAD AND TUF EFT INTO ANDERSON ROAD INTO ANDERSON ROAD TAXI RANK TO WYBANK TAXI RANK.	ROAD AND RIGHT INTO ROAD,TURN RIGHT INTO AND RIGHT INTO OSS TO JOIN FAIRVIEW HT INTO PADFIELD ROAD RN RIGHT INTO KINGS
	TURN RIGHT TURN RIGHT INTO KLOOFL RIGHT INTO D ROAD AND RI ROAD, PROCE MAIN ROAD, A ROAD AND RI	BANK TAXI RANK TURN RIGHT INTO DAHLIA DRIVE, RIGHT INTO INTO ROCK AND TURN RIGHT INTO WYBANK ROAD, RIGHT INTO INTO KRANTZVIEW ROAD AND TURN LEFT INTO EDWIN SWALES ANDS ROAD AND LEFT INTO BUCKINGHAM ROAD AND LEFT INTO DAN PIENAAR ROAD, LEFT INTO DOUGLAS ROAD AND TURN LEF IGHT INTO IMPANGELE ROAD, TURN LEFT INTO ABELIA ROAD AN EED TO WILLINGDON AVENUE TURN RIGHT INTO PIONEER ROAI IND TURN LEFT INTO VILLAGE ROAD LEFT INTO M13 AND TURN IGHT INTO ANDERSON ROAD INTO ANDERSON TAXI RANK AND YBANK TAXI RANK.	MARIEVALE DRIVE AND S ROAD AND PROCEED TO EMOLWENI ROAD AND T INTO KLOOF FALLS ND RIGHT INTO CHURCH D,PROCEED INTO OLD LEFT INTO OLD MAIN
12.6	9 WYEBANK A	AND WESTMEAD AND RETURN	
	TURN BACK E ROAD, TURN HILLCLIMB RO ROUTE AND T KYLAMI ROAD INTO ALBERT CROSS INTO	ANK TAXI RANK TURN RIGHT INTO FANNIN ROAD, PROCEED TO BY THE SAME ROAD AND TURN RIGHT INTO WYEBANK ROAD, PI LEFT INTO M13 AND RIGHT INTO RICHMOND ROAD, TURN RIGH DAD INTO GOODWOOD ROAD, PROCEED TO P.M.C. GROUP AND FURN RIGHT INTO HILLCLIMB ROAD, TURN LEFT INTO SUKUZA F D, TURN LEFT INTO CIRCUIT ROAD AND TURN LEFT INTO MALCO ROAD, TURN LEFT INTO WESTMEAD ROAD AND TURN LEFT INTO OLD MAIN ROAD AND TURN RIGHT INTO ANDERSON ROAD INTO ETURN TO WYEBANK ALONG THE SAME ROUTE.	ROCEED TO PIONEER T TO TRAFFORD ROAD, RETURN BY THE SAME ROAD, TURN RIGHT INTO DLM ROAD, TURN RIGHT FO RICHMOND ROAD,
12.7	WYEBANK TO	DURBAN AND RETURN.	
	SANDER ROA LEFT INTO OL DURBAN,LEF ROAD,RIGHT RANK AT WILI RETURN ALO STREET AND	ENI TAXI RANK PROCEED BY WYBANK ROAD, TURN LEFT INTO C D, TURN LEFT INTO CONVENTRY AVENUE, TURN RIGHT INTO SH D MAIN ROAD, TURN RIGHT INTO STAPLETON ROAD, LEFT INTO T INTO BEREA ROAD NORTH, PROCEED TO JOIN OLD DUTCH RO INTO UNIVERSITY AVENUE, RIGHT INTO LANCERS LANE, RIGHT LS ROAD TAXI RANK. NG WARWICK AVENUE/MARKET ROAD, LEFT INTO WEST STREE PROCEED DIRECTLY INTO WESTERN FREEWAY (N3) AND RETU THE SAME ROUTE IN THE OPPOSITE DIRECTION.	EPSTONE ROAD,TURN M13 JOIN N3 TOWARDS DAD,RIGHT INTO MARKET INTO WILLS ROAD AND T,LEFT INTO RUSSEL
12.8	1. MOLWENI 1	TO PINETOWN.	
	HILLCREST T	ENI TAXI RANK TURN RIGHT TO INANDA ROAD AND PROCEED P HEN TURN LEFT TO OLD MAIN ROAD AND LEFT TO M13 PROCE AD AND TURN RIGHT TO ANDERSON RD. INTO ANDERSON RD.	ED AND TURN LEFT INTO

	<b>transport</b> Department:         Transport         Province of KwaZulu-Natal	GAZETTE LGKZNG29-2018- OCT REGION: ALL
12.9	2. MOLWENI TO NEW GERMANY.	
	FROM MOLWENI TAXI RANK TURN RIGHT TO INANDA ROAD PROCEED TURN LEFT TO M13 AND TURN LEFT TO OLD MAIN ROAD IN PINETOWN RD. AND THEN TURN RIGHT TO LAUTH ROAD AND TURN LEFT TO CRO TO SHEPSTONE RD. TO NEW GERMANY AND TURN AROUND AND RET	AND TURN LEFT TO GLENUGIE MPTON STREET AND THEN LEFT
12.10	3. MOLWENI TO WESTMEAD.	
	FROM MOLWENI TAXI RANK TURN RIGHT TO INANDA RD. TURN LEFT C TO M13 TURN RIGHT TO RICHMOND ROAD LEFT TO TRAFFORD ROAD I LEFT ALEXANDER ROAD AND RETURN BY THE SAME ROUTE.	

	<b>transport</b> Department:         Transport         Province of KwaZulu-Natal		GAZETTE LGKZNG29-2018- OCT REGION: ALL
1)	Application Number: APP0104912	2)	Gazette Number: LGKZNG29-2018-OCT
3)	Applicant: B WILLIAMS ID NO. 6006195162087 Association: PMBURG LONG DISTANCE TAXI ASSOCIATION	4)	<b>Applicant Address:</b> 25 CORBERT CRESCENT ROAD WESTGATE KWAZULU-NATAL
5)	Existing Licence Holder: NOT APPLICABLE ID NO. NOT APPLICABLE	6)	3201 Existing Licence Holder Address: NOT APPLICABLE
7)	Type of application: NEW OPERATING LICENCE	8)	<b>Operating Licence Number:</b> LGKZN0403000461
9)	Vehicle Type: MINIBUS	10)	1 X 15 (SEATED) + 0 (STANDING)
11)	Region: UMGUNGUNDLOVU		
12.1	OUTBOUND ROUTE: FROM CHURCH ST RANK NO. 3 INTO OLD MARKET ST, INTO HENRIETTA ST, RIGH INTO JABU NDLOVU ST, LEFT INTO CHIEF ALBERT LUTHULI ST, INTO ALAN PATON ST ONTO N3, ONTO N2 TAKE OFF RAMP AT MAIN RD (R34) EMPANGENI TO APPROVED TAXI RANK AT EMPANGENI. INBOUND ROUTE: FROM APPROVED TAXI RANK AT EMPANGENI DIRECTLY ONTO MAIN RD (R34) ONTO N2 ONTO N3 TAKE OFF RAMP AT BHAMBATHA RD (OLD GREYTOWN RD), INTO CHURCH ST, RIGHT INT EAST ST, LEFT INTO PIETERMARITZ ST LEFT INTO BOSHOFF ST RIGHT INTO CHURCH ST, RIGHT INTO OTTO ST, LEFT INTO PIETERMARITZ ST, LEFT INTO PINE ST LEFT INTO CHURCH ST, RIGHT INTO WEST ST, LEFT INTO LANGALIBALELE ST, INTO OLD MARKET TO CHURCH ST RANK NO 3.		
12.3	MARKET TO CHURCH ST RANK NO 3. PIETERMARITZBURG - ISIPINGO (ASSOCIATION LIMIT: MAXIMUM 10 VEHICLE PER DAY) OUTBOUND ROUTE: FROM CHURCH ST RANK NO. 3 INTO OLD MARKET ST, INTO HENRIETTA ST, RIGHT INTO JABU NDLOVU ST, LEFT INTO CHIEF ALBERT LUTHULI ST, INTO ALAN PATON ST ONTO N3, ONTO N2 SOUTH BOUND, TAKE OFF AMP AT R102 PROSPECTON RD, TO APPROVED TAXI RANK AT ISIPINGO. INBOUND ROUTE: FROM APPROVED TAXI RANK AT ISIPINGO ONTO PROSPECTON ROAD ONTO N2 NORTH BOUND, ONTO N3, TAKE OFF RAMP AT BHAMBATHA RD (OLD GREYTOWN RD), INTO CHURCH ST, RIGHT INTO EAST ST, LEFT INTO PIETERMARITZ ST INTO LEFT INTO BOSHOFF ST RIGHT INTO CHURCH ST, RIGHT INTO OTTO ST, LEFT INTO PIETERMARITZ ST, LEFT INTO PINE ST, LEFT INTO CHURCH ST, RIGHT INTO WEST ST, LEFT INTO LANGALIBALELE ST, INTO OLD MARKET TO CHURCH ST RANK NO 3.		
12.4	PIETERMARITZBURG - KOKSTAD (ASSOCIATION OUTBOUND ROUTE: FROM CHURCH ST RANK N INTO JABU NDLOVU ST, LEFT INTO CHIEF ALBE ALEXANDRA RD, ONTO RICHMOND RD ONTO R! KOKSTAD. INBOUND ROUTE: FROM APPROVED TAXI RANK ONTO RICHMOND RD, INTO ALEXANDRA RD, LE RIGHT INTO CHURCH ST, RIGHT INTO WEST ST LEFT INTO CHURCH ST TO CHURCH ST RANK N	IO. 3 INTC RT LUTHU 56, N2 SO ( IN KOKS FT INTO ( , LEFT INT)	OOLD MARKET ST, INTO HENRIÉTTA ST, RIGHT JLI ST, INTO ALAN PATON ST, LEFT INTO UTH BOUND, TO APPROVED TAXI RANK IN TAD ONTO N2 NORTH BOUND, ONTO R 56 CAMPS DRIFT RD, RIGHT ONTO EDENDALE RD,

		transport		
R	STALLARE SAUTH	Transport Province of KwaZulu-Nata	al	LGKZNG29-2018- OCT REGION: ALL
12.5	OUTBOUI INTO JAB ALEXAND INBOUND INTO ALE ST, RIGH	ND ROUTE: FROM CHURCI U NDLOVU ST, LEFT INTO RA RD, ONTO RICHMOND ROUTE: FROM APPROVE XANDRA RD, LEFT INTO C	CHIEF ALBERT LUTHULI ST, INTO RD ONTO R56, TO APPROVED TA D TAXI RANK AT UMZIMKHULU ON	1 8 VEHICLES PER DAY) ET ST, INTO HENRIETTA ST, RIGHT ALAN PATON ST, LEFT INTO XI RANK AT UMZIMKHULU. NTO R 56 ONTO RICHMOND RD, DENDALE RD, RIGHT INTO CHURCH
12.6	OUTBOUI INTO VIC <sup>®</sup> N11 TO A INBOUND INTO OFF	ND ROUTE: FROM CHURCI FORIA RD, LEFT INTO CHA PPROVED TAXI RANK AT N ROUTE: FROM APPROVE FRAMP AT BHAMBATHA RI	TTERTON RD, INTO TOWN BUSH IEWCASTLE. D TAXI RANK AT NEWCASTLE ON'	ES PER DAY) ST, RIGHT INTO WEST ST, RIGHT RD ONTO N3 NORTH BOUND ONTO TO N11, ONTO N3 SOUTH BOUND H ST, RIGHT INTO OTTO ST, LEFT
12.7	OUTBOUI INTO VIC N11 TO A INBOUND ONTO OF	ND ROUTE: FROM CHURCI FORIA RD, LEFT INTO CHA PPROVED TAXI RANK AT L ROUTE: FROM APPROVEI F RAMP AT BHAMBATHA F	TTERTON RD, INTO TOWN BUSH ADYSMITH. D TAXI RANK AT LADYSMITH ONT	ST, RIGHT INTO WEST ST, RIGHT RD ONTO N3 NORTH BOUND ONTO
12.8	OUTBOUI INTO VIC RAMP AT INBOUND AT ESCO	ND ROUTE: FROM CHURCI FORIA RD, LEFT INTO CHA ESTCOURT SOUTH, ONTO ROUTE: FROM APPROVE JRT SOUTH ON RAMP, ON	TTERTON RD, INTO TOWN BUSH 0 R103 TO APPROVED TAXI RANK D TAXI RANK AT ESTCOURT ONTO	ST, RIGHT INTO WEST ST, RIGHT RD ONTO N3 NORTH BOUND, OFF AT ESTCOURT. O R 103 ONTO N3 SOUTH BOUND D (GREYTOWN RD), INTO CHURCH
12.9	PIETERM OUTBOUI INTO VIC ONTO R7 PIETERM INBOUND BOUND C	ARITZBURG - BERGVILLE ( ND ROUTE: FROM CHURCI FORIA RD, LEFT INTO CHA 4 TO APPROVED TAXI RAN ARITZBURG EMPTY. ROUTE: FROM APPROVEI NTO OFF RAMP AT BHAMI	ASSOCIATION LIMIT: MAXIMUM 6 H ST RANK NO 1. ONTO CHURCH TTERTON RD, INTO TOWN BUSH IK AT BERGVILLE, NO PICK UP AN	VEHICLES PER DAY) ST, RIGHT INTO WEST ST, RIGHT RD ONTO N3 NORTH BOUND, ID RETURN TO PICK UP ONTO R74 ONTO N3 SOUTH O CHURCH ST, RIGHT INTO OTTO
12.10	PIETERM DAY) OUTBOUI EDENDAL CONTINU INBOUND AT BULW MR7 INTC	ARITZBURG - UNDERBERG ND ROUTE: FROM CHURCH E RD INTO MR 7, LEFT INT E ON R617 TO APPROVED ROUTE: FROM APPROVED ER. NO DROP OFF, ONLY F	S VIA BULWER (ASSOCIATION LIM H ST TERMINAL NO 1 ONTO CHUR O R 617 DROP OFF AT APPROVE TAXI RANK IN UNDERBURG. D TAXI RANK IN UNDERBURG ON PICK UP AT BULWER TAXI RANK, I TO CHURCH ST, LEFT INTO EAST	IIT: MAXIMUM 12 VEHICLES PER
12.11	OUTBOUI EDENDAL 56 INTO N INBOUND RICHMON INTO CHU INTO CHU	ND ROUTE: FROM CHURCI LE RD, LEFT INTO CAMPS I I2 BACK ONTO R 56 TO AP ROUTE: FROM APPROVE ID RD, INTO ALEXANDRA F JRCH ST, RIGHT INTO WES	PROVED TAXI RANK AT MATATIE	ST, LEFT INTO KEAT ŚT, INTO RA RD, INTO RICHMOND RD, INTO R LE. O R 56 ONTO N2 ONTOR 56 INTO RIGHT INTO EDENDALE RD, RIGHT E LEFT INTO OLD MARKET LEFT

	transport         Department:         Transport         Province of KwaZulu-Natal	GAZETTE LGKZNG29-2018- OCT REGION: ALL
12.12	PIETERMARITZBURG - NEW HANOVER (ASSOCIATION LIMIT: MAXIMUM 10 V	/EHICLES PER DAY)
	OUTBOUND ROUTE: FROM DORPSPRUIT TAXI TERMINAL ONTO BHAMBATH APPROVED TAXI RANK AT NEW HANOVER, NO PICK UP OF PASSENGERS A PIETERMARITZBURG EMPTY.	
	INBOUND ROUTE: FROM APPROVED TAXI RANK IN NEW HANOVER NO PICH R33 ONTO BHAMBATHA RD INTO CHURCH ST, LEFT INTO WEST ST LEFT IN INTO EAST ST, RIGHT INTO CHURCH ST, INTO BHAMBATHA RD TO DORPSF	TO LANGALIBALELE ST LEFT
12.13	PIETERMARITZBURG - MOOI RIVER (ASSOCIATION LIMIT: MAXIMUM 10 VEH	IICLES PER DAY)
	OUTBOUND ROUTE: FROM DORPSRUIT TAXI TERMINAL ONTO BHAMBATHA NORTHBOUND TO APPROVED TAXI RANK AT MOOI RIVER.	A RD ONTO N3
	INBOUND ROUTE: FROM APPROVED TAXI RANK AT MOOI RIVER ONTO N3 S BHAMBATHA RD INTO CHURCH ST, RIGHT INTO OTTO ST, LEFT INTO PIETE PINE ST, LEFT INTO CHURCH ST, RIGHT INTO WEST ST, LEFT INTO LANGAL EAST ST, RIGHT INTO CHURCH ST TO DORPSPRUIT TAXI TERMINAL.	RMARITZ ST, LEFT INTO
12.14	PIETERMARITZBURG –UMTATA	
	OUTBOUND ROUTE:	
	FROM CHURCH ST RANK NO. 3 INTO OLD MARKET ST, INTO HENRIETTA ST ST, LEFT INTO CHIEF ALBERT LUTHULI ST, INTO ALAN PATON ST, LEFT INT RICHMOND RD ONTO R56, N2 SOUTH BOUND, TO APPROVED TAXI RANK A	O ALEXANDRA RD, ONTO
	INBOUND ROUTE:	
	FROM APPROVED TAXI RANK AT UMTATA ONTO N2 NORTH BOUND, ONTO INTO ALEXANDRA RD, LEFT INTO CAMPS DRIFT RD, RIGHT ONTO EDENDAL ST, RIGHT INTO WEST ST, LEFT INTO LANGALIBALELE ST, LEFT INTO RETIE ST TO CHURCH ST RANK NO 3.	LE RD, RIGHT INTO CHURCH
12.15	PIETERMARITZBURG – HARRISMITH	
	OUTBOUND ROUTE: FROM CHURCH ST RANK NO 1. ONTO CHURCH ST, RIGHT INTO WEST ST, F LEFT INTO CHATTERTON RD, INTO TOWN BUSH RD ONTO N3 NORTH BOUN RANK AT HARRISMITH, NO PICK UP OF PASSENGERS AND RETURN TO PIETERMARITZBURG EMPT	ND, TO APPROVED TAXI
	INBOUND ROUTE: FROM APPROVED TAXI RANK AT HARRISMITH (NO PICK UP OF PASSENGE BOUND ONTO OFF RAMP AT BHAMBATHA RD (GREYTOWN RD), INTO CHUR ST, LEFT INTO PIETERMARITZ ST, INTO PINE ST TO CHURCH ST RANK NO 7	RCH ST, RIGHT INTO OTTO
12.16	PIETERMARITZBURG- JOHANNESBURG	
	OUTBOUND ROUTE: FROM CHURCH ST RANK NO 2 ONTO CHURCH ST, RIGHT INTO WEST ST, R LEFT INTO CHATTERTON RD, INTO TOWN BUSH RD ONTO N3 NORTH BOUN LEFT INTO JEPPE ST, RIGHT INTO SAUER ST, RIGHT INTO BREE ST, LEFT IN WANDERERS STREET TAXI RANK IN JOHANNESBURG.	ND INTO M2 INTO RISSIK ST
	INBOUND ROUTE: FROM WANDERERS TAXI RANK IN JOHANNESBURG ONTO N3 INTO BHAMB RIGHT INTO OTTO ST, LEFT INTO PIETERMARITZ ST, LEFT INTO PINE ST, TO	ATHA RD INTO CHURCH ST, O CHURCH ST RANK NO 2

	<b>transport</b> Department:         Transport         Province of KwaZulu-Natal	GAZETTE LGKZNG29-2018- OCT REGION: ALL
12.17	FROM CHURCH ST RANK NO. 3 INTO OLD MARKET ST, INTO HE ST, LEFT INTO CHIEF ALBERT LUTHULI ST, INTO ALAN PATON ALICE ST RANK DBN. ALTERNATIVE OUTBOUND ROUTE: FROM CHURCH ST RANK N HENRIETTA ST, RIGHT INTO JABU NDLOVU ST, LEFT INTO CHIE PATON ST ONTO N3, ONTO M13, INTO OLD MAIN RD PINETOWI APPROVED RANK ON OLD MAIN RD IN PINETOWN, NO PICKING INTO OLD DUTCH RD INTO ALICE STREET RANK DURBAN. INBOUND ROUTE: FROM ALICE STREET RANK DURBAN. BHAMBATHA RD (OLD GREYTOWN RD), INTO CHURCH ST, RIG PIETERMARITZ ST LEFT INTO BOSHOFF ST RIGHT INTO CHURCH ST, LEFT INTO PINE ST, LEFT INTO CHURCH ST LANGALIBALELE ST, INTO OLD MARKET TO CHURCH ST RANK	ST ONTO N3, INTO OLD DUTCH RD, TO O. 3 INTO OLD MARKET ST, INTO EF ALBERT LUTHULI ST, INTO ALAN N, DROP OFF PASSENGERS AT G UP, FOLLOW OLD MAIN RD ONTO N3, TLY ONTO N3 TAKE OFF RAMP AT HT INTO EAST ST, LEFT INTO CH ST, RIGHT INTO OTTO ST, LEFT INTO T, RIGHT INTO WEST ST, LEFT INTO
12.18	PIETERMARITZBURG - IXOPO (ASSOCIATION LIMIT: MAXIMUM : ROUTE. FROM CHURCH ST RANK NO. 3 INTO OLD MARKET S JABU NDLOVU ST, LEFT INTO CHIEF ALBERT LUTHULI ST, INTO ALEXANDRA RD, ONTO RICHMOND RD ONTO R56, TO APPROV INBOUND ROUTE: FROM APPROVED TAXI RANK AT IXOPO ON ALEXANDRA RD, LEFT INTO CAMPS DRIFT RD, RIGHT ONTO EL RIGHT INTO WEST ST, LEFT INTO LANGALIBALELE ST, LEFT IN CHURCH ST RANK NO 3.	T, INTO HENRIETTA ST, RIGHT INTO O ALAN PATON ST, LEFT INTO 'ED TAXI RANK AT IXOPO. TO R 56 ONTO RICHMOND RD, INTO DENDALE RD, RIGHT INTO CHURCH ST,
12.19	PIETERMARITZBURG - RICHMOND (ASSOCIATION LIMIT: MAXIN ROUTE: FROM CHURCH ST RANK NO. 3 INTO OLD MARKET ST, NDLOVU ST, LEFT INTO CHIEF ALBERT LUTHULI ST, INTO ALAN ONTO RICHMOND RD ONTO R56, TO APPROVED TAXI RANK AT INBOUND ROUTE: FROM APPROVED TAXI RANK AT RICHMONE ALEXANDRA RD, LEFT INTO CAMPS DRIFT RD, RIGHT ONTO EI RIGHT INTO WEST ST, LEFT INTO LANGALIBALELE ST, LEFT IN CHURCH ST RANK NO 3.	, INTO HENRIETTA ST, RIGHT INTO JABU N PATON ST, LEFT INTO ALEXANDRA RD, T RICHMOND. O ONTO R 56 ONTO RICHMOND RD, INTO DENDALE RD, RIGHT INTO CHURCH ST,
12.20	PIETERMARITZBURG - GREYTOWN (ASSOCIATION LIMIT: 25 VE OUTBOUND ROUTE: FROM DORPSPRUIT TAXI TERMINAL ONT APPROVED TAXI RANK IN GREYTOWN. INBOUND ROUTE: FROM APPROVED TAXI RANK IN GREYTOWN CHURCH ST, LEFT INTO WEST ST LEFT INTO LANGALIBALELE CHURCH ST, INTO BHAMBATHA RD TO DORPSPRUIT TAXI TER	O BHAMBATHA RD ONTO R33 TO N ONTO R33 ONTO BHAMBATHA RD INTO ST LEFT INTO EAST ST, RIGHT INTO
12.21	PIETERMARITZBURG - KRANSKOP (ASSOCIATION LIMIT: MAXIN OUTBOUND ROUTE: FROM DORPSPRUIT TAXI TERMINAL ONTO TO APPROVED TAXI RANK IN KRANSKOP. INBOUND ROUTE: FROM APPROVED TAXI RANK IN KRANSKOP BHAMBATHA RD INTO CHURCH ST, LEFT INTO WEST ST LEFT EAST ST, RIGHT INTO CHURCH ST, INTO BHAMBATHA RD TO D	O BHAMBATHA RD ONTO R33 ONTO R74 ONTO R74 ONTO R33 ONTO INTO LANGALIBALELE ST LEFT INTO
12.22	FROM PIETERMARITZBURG TO HOWICK: FROM AN APPROVEI BASEMENT TURN LEFT INTO PIETERMARITZ THEN TURN LEFT CHURCH STREET, THEN LEFT BEFORE CHOTA MOTALA BRIDG DIRECTION. PROCEED ALONG AND TURN LEFT INTO R617 UNI ZEEDERBERG ROAD BECOMING MAIN ROAD IN HOWICK. PRO MORLING STREET THEN RIGHT INTO THE HOWICK TAXI RANK. FREEWAY PASS THE TURN R617 UNDERBERG AND PROCEED LEFT INTO R103 MIDMAR THEN RIGHT INTO R03 HOWICK AND ORDER TO JOIN MAIN ROAD THEN LEFT INTO MORLING STREE RANK. THERE SHALL BE NO PICKING UP AND DROPPING OFF PASSENGERS ON THE RETURN ROUTE	INTO SYMMON STREET THEN LEFT INTO GE TO JOIN N3 FREEWAY HARRISMITH DERBERG THEN RIGHT INTO DECEED AND THEN TURN LEFT INTO . ALTERNATIVE ROUTE: ALONG N3 ALONG TOWARDS MIDMAR DAM. TURN PROCEED TOWARDS THE LEFT IN ET AND RIGHT INTO THE HOWICK TAXI

		<b>transport</b> Department: Transport Province of KwaZulu-Natal			GAZETTE LGKZNG29-2018- OCT REGION: ALL
1)	Application N	Number: APP0104920	2)	Gazette Number: LG	KZNG29-2018-OCT
3)	Applicant: TI ID NO. 59051	M SIBISI	4)	Applicant Address: 2 LINEFERN PLACE REDFERN PHOENIX KWAZULU NATAL	
5)	Existing Lice ID NO. NOT A	nce Holder: NOT APPLICABLE APPLICABLE	6)	4068 <b>Existing Licence Hol</b> NOT APPLICABLE	der Address:
7)	Type of appli	cation: NEW OPERATING LICENCE	8)	Operating Licence N	umber: LKNKZN0116595
9)	Vehicle Type	: MINIBUS	10)	1 X 15 (SEATED) + 0	(STANDING)
11)	Region: GRE	ATER NORTH			
12.1	FROM AN ALONG D INTO NOF STREET, LEOPOLD CENTENA ALTERNA ALONG TI THE N2, L CENTENA INTO SOL ALTERNA ALONG R N2, ALON ROAD, RI (M21), AL	TO DURBAN Y OF THE INNER CIRCLE POINTS/RANKS ( 403 PASSING LANGALIBALELE SCHOOL, L RTH COAST ROAD (R102), INTO UMGENI R RIGHT INTO FIELD STREET AND PROCEEI 9 STREET, RIGHT INTO WARWICK AVENUE RY ROAD TAXI RANK. TIVE ROUTE HE ABOVE ROUTE INTO KWAMASHU HIGH EFT INTO THE ON-RAMP TO THE N3, ALOI RY ROAD AND PROCEED TO CENTENARY DIER'S WAY, RIGHT INTO SOLDIER'S WAY TIVE ROUTE OUTE (1) ABOVE, INTO KWAMASHU HIGH G THE N2 – (TURN LEFT INTO THE OFF-RA GHT INTO NORTH COAST ROAD, OR, TUR ONG THE OFF-RAMP, LEFT INTO UMGENI ND PROCEED TO SOLDIER'S WAY OR CEN	EFT IN OAD - D TO S INTC IWAY ( NG TH Y ROAY Y TAXI NAY ( NAY ( NA	ITO MR93, INTO KWAI (INTO SOLDIER'S WA SOLDIER'S WAY TAXI F CENTENARY ROAD A CENTENARY ROAD A CENTENARY ROAD A TAXI RANK), OR (INT RANK). (M25), TURN RIGHT INT D INANDA ROAD (M21 T INTO THE OFF-RAMI (M19), ALONG M19) –	MASHU HIGHWAY (M25), Y, RIGHT INTO QUEEN RANK), OR RIGHT INTO AND PROCEED TO TO THE ON-RAMP TO CH ROAD, - (LEFT INTO TO ALICE STREET, RIGHT TO THE ON-RAMP TO THE ), INTO SEA COW LAKE P TO INANDA ROAD INTO UMGENI ROAD
	(RIGHT AI SCHOOL OF THE R DURBAN FROM SC INTO NOF ALONG M PROCEEL KRAAL). F JOURNEY ALTERNA FROM SC LEOPOLD	ILANGE CASH AND CARRY ON WESTHAM LONG AND LEFT INTO D403, OR, FOLLOW ON THE SOUTH SIDE) – LEFT INTO MR93, OUTES DETAILED ABOVE. ROUTE: TO AMAOTI ILDIER'S WAY TAXI RANK INTO FIELD STR RTH COAST ROAD, INTO KWAMASHU HIGH R93, TURN RIGHT INTO D403, ALONG D40 D TO ANY OF THE INNER CIRCLE POINTS O RESTRICTED FROM PICKING UP AT KWA L Y AND FROM SETTING DOWN ON THE RET TIVE ROUTE ILDIER'S WAY TAXI RANK INTO FIELD STR STREET, INTO CANONGATE ROAD, INTO O ON-RAMP TO THE N2, INTO N2, ALONG T	THE F INTO I EET, II IWAY 3 PAS OR INF ANGA URN J EET, L THE N	OAD WHICH GOES PA WAMASHU HIGHWAY (M25), ALONG M25, IN SING LANGALIBALELE FORMAL RANKS ON R LIBALELE SCHOOL OF OURNEY. EFT INTO LEOPOLD S I3 WESTERN FREEWA	ASS OHLANGE HIGH ( (M25), AND ALONG ANY , INTO UMGENI ROAD, TO MAIN ROAD 93, E SCHOOL, AND OAD D403 (MFEKA'S N THE FORWARD STREET, ALONG AY, ALONG THE N3, LEFT
	HIGHWAY RETURN FROM CE INTO ALB	' (MR25), INTO MR93, AND CONTINUE AS F	PER TH MARK NORTH	IE RETURN ROUTE 1 ET ROAD LEFT INTO A I COAST ROAD, INTO	ABOVE. ALICE STREET, LEFT KWAMASHU HIGHWAY

	<b>transport</b> Department:         Transport         Province of KwaZulu-Natal	GAZETTE LGKZNG29-2018- OCT REGION: ALL
12.2	FROM ANY OF THE INNER CIRCLE POINTS / INFORMAL RANKS (AMAOTI) ON KRAAL), ALONG ROAD D403, PASSING LANGALIBALELE SCHOOL, TURN LEF KWAMASHU HIGHWAY (M25), LEFT INTO THE ON-RAMP TO THE N2, LEFT ALC INTO M41 OFF-RAMP, LEFT INTO METROPOLITAN ROUTE (M41), INTO MOUN THE HOTEL AND RETURN.	T INTO MAIN ROAD 93, INTO ONG THE N2, TURN LEFT
12.3	1. AMAOTI TO CROSS ROADS (KWAMASHU). FROM AMAOTI (INNER CIRCLE POINTS), ALONG D403 PASS LANGALIBALELE ROAD 93, ALONG MR93, INTO KWAMASHU HIGHWAY (M25), TURN LEFT INTO MALANDELA ROAD / MR93 (CROSS ROADS) TAXI RANK AND RETURN ALONG RETURN ROUTE 4 4.2. KWAMASHU CROSS ROADS TO AMAOTI	THE OFF-RAMP TO
	FROM KWAMASHU CROSS ROADS TAXI RANK (CORNER OF MALANDELA RO MALANDELA ROAD, LEFT INTO THE ON-RAMP TO KWAMASHU HIGHWAY (M2 ALONG MAIN ROAD 93, TURN RIGHT INTO D403, ALONG D403, PASSING LAN PROCEED TO ANY OF THE INNER CIRCLE POINTS / INFORMAL RANKS ON RO	5), INTO MAIN ROAD 93, GALIBALELE SCHOOL AND
12.4	AMAOTI TO VERULAM FROM AMAOTI (INNER CIRCLE POINTS) ZWELISHA INFORMAL RANK, MFEKA ALONG D403 PASSING LANGALIBALELE SCHOOL, LEFT INTO MAIN ROAD 92, KWAMASHU HIGHWAY, LEFT INTO THE ON-TAMP TO THE PROVINCIAL ROAD RIGHT INTO WICKS STREET, TURN LEFT INTO TODD STREET, RIGHT INTO IF PROCEED TO AN APPROVED TAXI RANK ON IRELAND STREET AND RETURN	ALONG MR93 INTO 0 (R102), ALONG R102, RELAND STREET AND
12.5	AMAOTI TO UMHLANGA ROCKS FROM ANY OF THE INNER CIRCLE POINTS / INFORMAL RANKS ON ROAD D40 ALONG D403, TURNING LEFT JOINING WESTHAM DRIVE, LEFT INTO LENHAM NORTHERN DRIVE, LEFT INTO PHOENIX HIGHWAY, ALONG PHOENIX HIGHW THE ON-RAMP TO M41, ALONG M41, LEFT INTO THE OFF-RAMP TO UMHLANO LEFT INTO UMHLANGA ROCKS DRIVE, ALONG M12, TURN RIGHT INTO LIGHT TANAGER WAY AND PROCEED TO AN APPROVED TAXI RANK ON TANAGER	I DRIVE, RIGHT INTÓ AY, TURNING RIGHT INTO GA ROCKS DRIVE (M12), HOUSE ROAD, LEFT INTO

This gazette is also available free online at www.gpwonline.co.za

Printed by and obtainable from the Government Printer, Bosman Street, Private Bag X85, Pretoria, 0001. Contact Centre Tel: 012-748 6200. eMail: info.egazette@gpw.gov.za Publications: Tel: (012) 748 6053, 748 6061, 748 6065