

IMPORTANT NOTICE

The Government Printing Works will not be held responsible for faxed documents not received due to errors on the fax machine or faxes received which are unclear or incomplete. Please be advised that an "OK" slip, received from a fax machine, will not be accepted as proof that documents were received by the GPW for printing. If documents are faxed to the GPW it will be the sender's responsibility to phone and confirm that the documents were received in good order.

Furthermore the Government Printing Works will also not be held responsible for cancellations and amendments which have not been done on original documents received from clients.

CONTENTS				INHOUD				
No.		Page No.	Gazette No.	No.		Bladsy No.	Koerant No.	
Transport, Department of				Vervoer,	Departement van			
	Border Road Transport Agency tions for permits:	/:			Oorgrenspadvervoeragentskap aansoek permitte:	(-		
Menlyn	1	3	35418		Menlyn	3	35418	
Applica mits:	tions for Public Road Carrier Per-				Aansoeke om Openbare Padvervoerper mitte:	r-		
	ood esburg				Goodwood Johannesburg		35418 35418	

CROSS-BORDER ROAD TRANSPORT AGENCY

APPLICATIONS FOR PERMITS

Particulars in respect of applications for permits as submitted to the Cross-Border Road Transport Agency, indicating, firstly, the reference number, and then-

- (i) the name of the applicant and the name of the applicant's representative, if applicable;
- (ii) the country of departure, destination and, where applicable, transit;
- (iii) the applicant's postal address or, in the case of a representative applying on behalf of the applicant, the representative's postal address;
- (iv) the number and type of vehicles, including the carrying capacity of each vehicle; and
- (v) a full route description

Particulars concerning any existing authorization of the applicant must be available for scrutiny at the offices of the Agency.

In terms of the regulation 3 of the Cross-Border Road Transport Regulations, 1998, if any interested party wants to object to an application being granted, he or she has to do so by putting the reasons therefor in writing and handing over five copies thereof personally, or by posting them by registered post, to the Regulatory Committee, and so handing over or posting one copy thereof to the applicant or his or her representative, within 21 days of the publication in the Gazette.

MENLYN

Address to which representations must be submitted:

The Chief Executive Officer, PO Box 560, Menlyn, 0063 and the respective applicant.

Full particulars in respect of each applicant are open to inspection at the Regulatory Committee, Glen Manor Office Block, Building No 3, Frikkie de Beer Street, Menlyn, Pretoria, 0063.

O.P. 581528(2) DOZ AIRLINE CC I.N. 200823628623(3) Regions: Republic of South Africa/Transit Zimbabwe/Zambia (4) NO 3 THE CRESCENT MORNINGSIDE JOHANNESBURG 2191(5) **New Permit** (6) 1 x 63 passenger Bus (Single Deck) (7) Passengers on a particular bus route and their personal effects from Fleet Africa Cross-Border Bus Rank, Newton Johannesburg onto the Nl North pass Pretoria, Mantsole, Zebediela, Mokopane, Polokwane, Makhado and Musina to the RSA/Zimbabwe Border at Beit Bridge Border Post onto the A6 pass Bubi, Runde, Shurugwi, Gweru, Kwekwe, Kadoma, Chinhoyi to the RSA onto the A8 pass Hwange to the Zimbabwe/Zambia Border at Chirundu border post pass Kafue, Chilanga, Kabwe, Kapiri and Ndola to Kitwe, Kaunda Square, Zambia. Return via the same route in reverse. Time Table:

Forward Journey:

D 08:00 Johannesburg, Fleet Africa Cross-Border Bus Rank, Newton Pretoria Mantsole Weigh Bridge Zebediela Mokopane Polokwane Musina A 16:00 Beit Bridge border post RSA D 20:00 Beit Bridge border post Zimbabwe Bubi Runde Sirugwi Gweru Kwekwe Kadoma Chegutu Chinhovi Karoi Chirundu border post Kafue Chilanga Lusaka Kabwe Kapiri Mposhi Ndola A 22:00 Kitwe Return Journey: D 06:00 Kitwe Ndola Kapiri Mposhi Kabwe D 11:00 Lusaka Chilanga Kafue A 14:00 Chirundu border post D 16:00 Chirundu border post Karoi Chinhoyi Chegutu Kadoma Kwekwe Gweru Sirugwi Runde River Bubi A 01:30 Beit Bridge border post D 05:00 Beit Bridge border post Musina Polokwane Mokopane Zebediela Mantsole Weigh Bridge Pretoria A 10:00 Johannesburg, Fleet Africa Cross-Border Bus Rank, Newton

O.P. 581560(2) MZAMO T I.N. 7912075250083(3) Regions: Republic of South Africa/Mozambique (4) C/O GREATER KRUGERSDORP TAXI ASSOCIATION P O BOX 157 KAGISO 21754(5) **New Permit** (6) 1 x 15 passenger Micro bus(7) Taxi Passengers and their personal effects from Mogale City, Leratong Taxi Rank Adcock Street, left into R41 onto the M2 onto the N12 pass Benoni, Boksburg at Witbank joins the N4 pass Middelburg, Machadodorp, into Louis Trichardt Street Nelspruit onto the N4 pass Kaapmuiden, Malelane, Hectorspruit, Komatipoort to the RSA/Mozambique Border at

Lebombo Border Post onto the EN4 pass Maputo onto the EN1 to Macia, Chokwe, Chibuto and Xai-Xai and return via the same route in reverse. Subject to the condition that passengers will only be picked up from Leratong Taxi Rank in Mogale City and set down at Xai-Xai Taxi Rank in Mozambique on the forward journey and passengers will only be picked up from Xai-Xai Taxi Rank in Mozambique and set down at Leratong Taxi Rank in Mogale City on the return journey.

O.P. 581644(2) TLOU HS I.N. 6302200370082(3) Regions: Republic of South Africa/Swaziland (4) C/O PRETORIA UNITED LONG DISTANCE TAXI ORGANISATION PO BOX 24596 INNESDALE 0031(5) New Permit (6) 1 x 19 passenger Midi-Bus(7) Taxi Passengers and their personal effects from Pretoria, Dr Savage Taxi Rank, turn right into Dr Savage Street and proceed to Prinsloo Street, turn left into Schoeman Street, proceed onto N4 pass Bronkhorstpruit, Witbank and Middelburg to Wonderfontein, turn right and proceed to Carolina and Lochiel through the RSA/Swaziland border at Oshoek/Ngwenya border post, join the M3 via Motjane, Mbabane Ezulwini, Mahlanya and Matsapa to Manzini, turn into Ngwenya Street and turn left into Manzini Taxi Rank. Return via the same route in reverse. Subject to the condition that passengers will be picked up from Dr Savage Taxi Rank in Pretoria and set down at the Manzini Taxi Rank in Swaziland on the forward journey and that passengers will be picked up from Manzini Taxi Rank in Swaziland and set down at the Pr Savage Taxi Rank in Pretoria on the return journey. No intermediate passengers may be picked up on the route.

O.P. 581649(2) DOZ AIRLINE CC I.N. 200823628623(3) Regions: Republic of South Africa/Transit Zimbabwe/Transit Zambia/Malawi (4) NO 3 THE CRESCENT MORNINGSIDE JOHANNESBURG 2191(5) New Permit (6) 1 x 63 passenger Bus (Single Deck) (7) Passengers on a particular bus route and their personal effects from Fleet Africa Cross-Border Bus Rank, Newton Johannesburg onto the N1 North pass Pretoria, Mantsole, Zebediela, Mokopane, Polokwane, Makhado and Musina to the RSA/Zimbabwe Border at Beit Bridge Border Post onto the A6 pass Masvingo, Harare, and Mutoko to the Zimbabwe/Mozambique border at Nyamapanda border post pass Tete to the Mozambique/Zambia border at Cochemane border post to the Zambia/Malawi border at Dedza border post pass Lilongwe to Mzuzu in Malawi. Return via the same route in reverse. Subject to the condition that on the forward journey passengers will be picked up from Fleet Africa Cross-Border Bus Rank, Newton Johannesburg and set down at Mzuzu in Malawi and that on the return journey passengers will be picked up from the route. Time Table: Forward Journey:

D 09:00 Johannesburg Fleet Africa Cross-Border Bus Rank, Newton Pretoria Mantsole, Weigh Bridge Zebediela, Sasol Garage Mokopane, Weigh Bridge Polokwane Musina A 16:00 Beit Bridge Border Post RSA D 20:00 Beit Bridge Border Post Zimbabwe Masvingo Harare, Sasol Garage Mutoko Nyamapanda border post Cochemane border post Tete Calomue Border post Lilongwe Mzuzu, Malawi Return Journey: D 19:00 Mzuzu, Malawi Mzimba Dedza border post Calomue Border post Tete Cochemane border post Nyamapanda border post Mutoko Harare, Sasol Garage Masvingo Beit Bridge Border Post Zimbabwe Beit Bridge Border Post RSA Musina Polokwane Mokopane Pretoria

A 14:00 Johannesburg Fleet Africa Cross-Border Bus Rank, Newton

O.P. 581659(2) CHRIS LE ROUX TOERE BK I.N. 973195123(3) Regions: Republic of South Africa -Tourism (4) PO BOX 83516 DOORNPOORT 0017(5) **New Permit** (6) 2 x 71 passenger Bus (Single Deck) (7) **BOTSWANA:** Tourists and their personal effects touring or transiting through the Republic of Botswana. 1. From a point within the Republic of South Africa touring or transiting the Republic of Botswana via the RSA/Botswana border post at: a) Ramatlabama or: b) Kopfontein, c)

Skilpadshek, d) Grobler's Bridge, e) Stockpoort and f) Pontdrift 2. From a point within the Republic of Botswana to a point within the Republic of South Africa via the Botswana/RSA border post at: a) Pontdrift or: b) Marin's Drift c) Parr's Halt d) Tlokweng, e) Pioneer Gate and f) Ramatlabama. LESOTHO: Tourists and their personal effects on tours into the Kingdom of Lesotho: 1. From a point within the Republic of South Africa touring the Kingdom of Lesotho via the RSA/Lesotho border post at: a) Caledonspoort or: b) Ficksburg Bridge, c) Maseru Bridge, d) Van Rooyen's Gate and e) Qacha's Nek f) Ramatseliso's Gate g) Tele Bridge h) Sephapu's Gate i) Peka Bridge j) Monontsa's Pass k) Sanipass 1) Ongeluksnek and m) Bushman's Nek 2. From a point within the Kingdom of Lesotho to a point within the Republic of South Africa via the Lesotho/RSA border post at: a) Caledonspoort or: b) Maputsoe, c) Maseru Bridge, d) Makhaleng Bridge e) Qacha's Nek f) Ramatseliso's Gate g) Tele Bridge h) Sephapu's Gate i) Peka Bridge j) Monontsa's Pass k) Sanipass l) Ongeluksnek and m) Nkonkoana. NAMIBIA: Tourists and their personal effects touring or transiting through the Republic of Namibia. 1. From a point within the Republic of South Africa touring or transiting the Republic of Namibia via the RSA/Namibia border post at: a) Vioolsdrift or b) Onseepkans and c) Nakop d) Rietfontein/Klein Menasse or the RSA/Botswana border gate at d) Ramatlabama or: e) Skilpadshek, f) Kopfontein and g) Grobler's Bridge in transit or touring through the Republic of Botswana to the Botswana/Namibia border post at h) Buitepos or: i) Mohembo and j) Ngoma i) Mata-Mata 2. From a point within the Republic of Namibia to a point within the Republic of South Africa via the Namibia/RSA border post at: a) Noordoewer or: b) Vioolsdrift or c) Ariamsvlei d) Rietfontein/Klein Menasse, or the Namibia/Botswana border gate at: e) Buitepos, f) Mohembo g) Mata-Mata and h) Ngoma touring or transiting through the Republic of Botswana to the Botswana/RSA border post at i) Ramatlabama or: j) Pioneers Gate, k) Tlokweng and l) Martin's Drift. SWAZILAND: Tourists and their personal effects touring or transiting through the Kingdom of Swaziland: 1. From a point within the Republic of South Africa touring or transiting within the Kingdom of Swaziland via the RSA/Swaziland border post at: a) Border Gate or: b) Jeppe's Reef, c) Josefsdal, d) Oshoek, e) Nerston, f) Houtkop g) Mahamba and h) Golela or the Swaziland/Mozambique border at i) Mhlumeni or j) Namaacha. 2. From a point within the Kingdom or Swaziland to a point within the Republic of South Africa via the Swaziland/RSA border post at: a) Mananga or: b) Matsamo, c) Bulembu, d) Ngwenya, e) Sandlane, f) Sicunusa, g) Mahamba and h) Lavumisa or the Mozambique/Swaziland border at i) Goba Fronteira or j) Lomahasha. ZIMBABWE: Tourists and their personal effects on tours into or through Zimbabwe: 1. From a point situated within the Republic of South Africa touring or transiting the Republic of Zimbabwe via the RSA/Zimbabwe border post at: a) Beit Bridge or the RSA/Botswana border post at: b) Ramatlabama or: c) Skilpadshek, d) Kopfontein, e) Grobler's Bridge, f) Stockpoort and g) Pontdrift touring or transiting through the Republic of Botswana to the Botswana/Zimbabwe border post at h) Kazungula or i) Plumtree or through the Zimbabwe/Mozambique border post at j) Mutare or: k) Mt Selinda, l) Nyama-Panda 2. From a point within the Republic of Zimbabwe touring or transiting within the Republic of South Africa, via the Zimbabwe/RSA border post at a) Beit Bridge, or the Zimbabwe/Botswana border post at b) Plumtree or c) Kazungula, touring or transiting through the Republic of Botswana to the Botswana/RSA border at: d) Pontdrift or: e) Martin's Drift, f) Parr's Halt, g) Tlokweng, h) Pioneer Gate and i) Ramatlabama or the Zimbabwe/Mozambique border post at j) Machipanda or: k) Espungabera, 1) Cochemane. MOZAMBIQUE: Tourists and their personal effects on tours into or through the Republic of Mozambique: 1. From a point within the Republic of South Africa touring or transiting within the Republic of Mozambique via the RSA/Mozambique border post at a) Lebombo or the RSA/Swaziland border post at: b) Golela or: c) Mahamba, d) Nerston, e) Oshoek, f) Josefsdal and g) Jeppe's Reef touring or transiting through the Kingdom of Swaziland to the Swaziland/Mozambique border at h) Lomahasha or through the Mozambique/Zimbabwe border at: i) Mutare or j) Mt Selinda and k) Nyama-panda. 2. From a point situated within the Republic of Mozambique to a point within the Republic of South Africa via the Mozambique/RSA border post at: a) Ressano Garcia or the Mozambique/Swaziland border at b) Namaacha touring or transiting through the Kingdom of Swaziland to the Swaziland/RSA border at: c) Lavumisa or: d) Mahamba, e) Sandlane, f) Ngwenya, g) Bulembu and h) Matsamo or through the Mozambique/Zimbabwe border post at: i) Mutare or: j) Espungabera and k) Cochemane. ZAMBIA: Tourists and their personal effects on tours into and through the Republic of Zambia. 1. From a point within the Republic of South Africa touring or transiting within the Republic of Zambia via the RSA/Zimbabwe border at: a) Beit Bridge, touring or transiting through Zimbabwe to the Zimbabwe/Zambia border post at: b) Chirundu or: c) Kariba, d) Kazungula and e) Victoria Falls, or via the RSA/Botswana border post at: f) Ramatlabama or: g) Skilpadshek, h) Kopfontein, i) Grobler's Bridge, j) Stockpoort and k) Pontdrift touring or transiting through the Republic of Botswana to the Botswana/Zambia border at: 1) Kazungula, or through the Botswana/Zimbabwe border post at: m) Kazungula Road or: n) Padamatenga and o) Plumtree. 2. From a point within the Republic of Zambia to a point within the Republic of South Africa via the Zambia/Zimbabwe border post at: a) Chirundu or: b) Siavonga, c) Livingstone and d) Kazungula in transit or touring through the Republic of Zimbabwe to the Zimbabwe/RSA border post at: e) Beit Bridge, or in transit or touring through the Republic of Zimbabwe to the Zimbabwe/Botswana border post at: f) Ramokawebana or: g) Padamatenga and h) Kazungula Road, in transit or touring through the Republic of Botswana to the Botswana/RSA border post at: i) Pontdrift or: j) Martin's Drift, k) Parr's halt, l) Tlokweng, m) Pioneer Gate and n) Ramatlabama or through the Zambia/Botswana border post at: o) Kazungula Ferry. MALAWI: Tourists and their personal effects touring or transiting through the Republic of Malawi. 1. From a point within the Republic of South Africa to a point within the Republic of Malawi via the RSA/Zimbabwe border at a) Beit Bridge in transit or touring through Zimbabwe to the Zimbabwe/Mozambique border at: b) Nyamapanda or: c) Mt Selinda d) Mutare and e) Sango, in

transit or touring through Mozambique to the Mozambique/Malawi border at: f) Zobue or: g) Milange, h) Ulongwe and i) Mandimba, or from a point within the RSA to the RSA/Mozambique border post at: j) Lebombo touring or transiting through Mozambique to the Mozambique/Malawi border post at: k) Zobue, or to the RSA/Swaziland border post at: l) Border Gate or: m) Jeppe's Reef, n) Josefsdal, o) Oshoek, p) Nerston q) Mahamba or r) Golela touring or transiting through Swaziland to the Swaziland/Mozambique border post at: s) Lomahasha or t) Goba Fronteira in transit to the Mozambique/Malawi border post at u) Zobue. 2. From a point within the Republic of Malawi to a point within the Republic of South Africa via the Malawi/Mozambique border post at: a) Mwanza, touring or transiting Mozambique to the Mozambique/RSA border post at: b) Ressano Garcia, touring or transiting Mozambique to the Mozambique/Zimbabwe border post at c) Cochemane or: d) Chicualacuala, e) Espungabera and f) Machipanda, touring or transiting Zimbabwe to the Zimbabwe/RSA border at g) Beit Bridge or from Mwanza to the Mozambique/Swaziland/RSA border post at: j) Mananga or: k) Matsamo, l) Bulembu, m) Ngwenya, n) Sandlane, o) Mahamba and p) Lavumisa. NOTE: Subject to the condition that no scheduled inter-city or inter-town services may be operated in terms of this permit.

O.P. 581668(2) SEKHOMBA KH I.N. 5902195742087(3) Regions: Republic of South Africa/Botswana (4) C/O GREATER WESTONARIA TAXI ASSOCIATION PO BOX 1174 WESTONARIA 1780(5) New Permit (6) 1 x 15 passenger Micro bus (7) Taxi Passengers and their personal effects from Westonaria Taxi Rank via Carletonville, Derby, Koster, Swartruggens, Zeerust, through the RSA/Botswana border at Kopfontein/Tlokweng border post to Gaborone Taxi Rank. Return via same route in reverse. Subject to the condition that passengers will be picked up from Westonaria Taxi Rank in Westonaria and set down at the Gaborone Taxi Rank in Botswana on the forward journey and that passengers will be picked up from Gaborone Taxi Rank in Botswana and set down at the Westonaria Taxi Rank in botswana and set down at the picked up from Gaborone Taxi Rank in Botswana mand set down at the Westonaria Taxi Rank in Westonaria Taxi Rank in Westonaria Taxi Rank in Westonaria Taxi Rank in botswana and set down at the Westonaria Taxi Rank in Westonaria Taxi Rank in Westonaria Taxi Rank in Botswana and set down at the Westonaria Taxi Rank in Westonaria on the return journey. No intermediate passengers may be picked up on the route.

O.P. 581785(2) NDLOVU M I.N. 6207285357088(3) Regions: Republic of South Africa/Zimbabwe (4) C/O GREATER TUBATSE CROSS BORDER TAXI ASSOCIATION P O BOX 1314 BURGERSFORT 1150(5) **New Permit** (6) 1 x 14 passenger Micro bus(7) Taxi passengers and their personal effects from Burgersfort Taxi Rank, turn right into Dirk Winterbach Street, onto R37, pass Polokwane through Church Street, turn Right into Grobler Street, left into Market Street, onto N1 North pass Makhado and Musina to the RSA/ZIMBABWE Border at Beit Bridge border post onto A4 pass Bubi Village, Lundi and Masvingo, turn left onto A9 pass Zvishavane [Mansava] to Gweru and set down at Gweru Bus Taxi Rank situated at MAIN Street. Return via same route in reverse. Subject to the condition that on the forward journey passengers may be picked up only from Burgersfort Taxi Rank and set down at Gweru Bus/Taxi Rank and that on the return journey passengers may be picked up only from Gweru Bus/Taxi Rank and set down at Burgersfort Taxi Rank. No intermediate passengers may be conveyed on the route.

O.P. 582055(2) WILDLIFE ADVENTURES (PTY)LTD I.N. 200703432907(3) Regions: Republic of South Africa - Tourism (4) PO BOX 50425 WATERFRONT CAPE TOWN 8000(5) New Permit (6) 1 x 15 passenger Micro bus(7) BOTSWANA: Tourists and their personal effects touring or transiting through the Republic of Botswana. l. From a point within the Republic of South Africa touring or transiting the Republic of Botswana via the RSA/Botswana border post at: a) Ramatlabama or: b) Kopfontein, c) Skilpadshek, d) Grobler's Bridge, e) Stockpoort and f) Pontdrift 2. From a point within the Republic of Botswana to a point within the Republic of South Africa via the Botswana/RSA border post at: a) Pontdrift or: b) Marin's Drift c) Parr's Halt d) Tlokweng, e) Pioneer Gate and f) Ramatlabama. LESOTHO: Tourists and their personal effects on tours into the Kingdom of Lesotho: 1. From a point within the Republic of South Africa touring the Kingdom of Lesotho via the RSA/Lesotho border post at: a) Caledonspoort or: b) Ficksburg Bridge, c) Maseru Bridge, d) Van Rooyen's Gate and e) Qacha's Nek f) Ramatseliso's Gate g) Tele Bridge h) Sephapu's Gate i) Peka Bridge j) Monontsa's Pass k) Sanipass l) Ongeluksnek and m) Bushman's Nek 2. From a point within the Kingdom of Lesotho to a point within the Republic of South Africa via the Lesotho/RSA border post at: a) Caledonspoort or: b) Maputsoe, c) Maseru Bridge, d) Makhaleng Bridge e) Qacha's Nek f) Ramatseliso's Gate g) Tele Bridge h) Sephapu's Gate i) Peka Bridge j) Monontsa's Pass k) Sanipass l) Ongeluksnek and m) Nkonkoana. NAMIBIA: Tourists and their personal effects touring or transiting through the Republic of Namibia. 1. From a point within the Republic of South Africa touring or transiting the Republic of Namibia via the RSA/Namibia border post at: a) Vioolsdrift or b) Onseepkans and c) Nakop d) Rietfontein/Klein Menasse or the RSA/Botswana border gate at d) Ramatlabama or: e) Skilpadshek, f) Kopfontein and g) Grobler's Bridge in transit or touring through the Republic of Botswana to the Botswana/Namibia border post at h) Buitepos or: i) Mohembo and j) Ngoma i) Mata-Mata 2. From a point within the Republic of Namibia to a point within the Republic of South Africa via the Namibia/RSA border post at: a) Noordoewer or: b) Vioolsdrift or c) Ariamsvlei d) Rietfontein/Klein Menasse, or the Namibia/Botswana border gate at: e) Buitepos, f) Mohembo g) Mata-Mata and h) Ngoma touring or transiting through the Republic of Botswana to the Botswana/RSA border post at i) Ramatlabama or: j) Pioneers Gate, k) Tlokweng and l) Martin's Drift. SWAZILAND: Tourists and their personal effects touring or transiting through the Kingdom of Swaziland: 1. From a point within the Republic of South Africa touring or transiting within the Kingdom of Swaziland via the RSA/Swaziland border post at: a) Border Gate or: b) Jeppe's Reef, c) Josefsdal, d) Oshoek, e) Nerston, f) Houtkop g) Mahamba and h) Golela or the Swaziland/Mozambique border at i) Mhlumeni or j) Namaacha. 2. From a point within the Kingdom or Swaziland to a point within the Republic of South Africa via the

Swaziland/RSA border post at: a) Mananga or: b) Matsamo, c) Bulembu, d) Ngwenya, e) Sandlane, f) Sicunusa, g) Mahamba and h) Lavumisa or the Mozambique/Swaziland border at i) Goba Fronteira or j) Lomahasha. ZIMBABWE: Tourists and their personal effects on tours into or through Zimbabwe: 1. From a point situated within the Republic of South Africa touring or transiting the Republic of Zimbabwe via the RSA/Zimbabwe border post at: a) Beit Bridge or the RSA/Botswana border post at: b) Ramatlabama or: c) Skilpadshek, d) Kopfontein, e) Grobler's Bridge, f) Stockpoort and g) Pontdrift touring or transiting through the Republic of Botswana to the Botswana/Zimbabwe border post at h) Kazungula or i) Plumtree or through the Zimbabwe/Mozambique border post at j) Mutare or: k) Mt Selinda, l) Nyama-Panda 2. From a point within the Republic of Zimbabwe touring or transiting within the Republic of South Africa, via the Zimbabwe/RSA border post at a) Beit Bridge, or the Zimbabwe/Botswana border post at b) Plumtree or c) Kazungula, touring or transiting through the Republic of Botswana to the Botswana/RSA border at: d) Pontdrift or: e) Martin's Drift, f) Parr's Halt, g) Tlokweng, h) Pioneer Gate and i) Ramatlabama or the Zimbabwe/Mozambique border post at j) Machipanda or: k) Espungabera, 1) Cochemane. MOZAMBIQUE: Tourists and their personal effects on tours into or through the Republic of Mozambigue: 1. From a point within the Republic of South Africa touring or transiting within the Republic of Mozambique via the RSA/Mozambique border post at a) Lebombo or the RSA/Swaziland border post at: b) Golela or: c) Mahamba, d) Nerston, e) Oshoek, f) Josefsdal and g) Jeppe's Reef touring or transiting through the Kingdom of Swaziland to the Swaziland/Mozambique border at h) Lomahasha or through the Mozambique/Zimbabwe border at: i) Mutare or j) Mt Selinda and k) Nyama-panda. 2. From a point situated within the Republic of Mozambique to a point within the Republic of South Africa via the Mozambique/RSA border post at: a) Ressano Garcia or the Mozambique/Swaziland border at b) Namaacha touring or transiting through the Kingdom of Swaziland to the Swaziland/RSA border at: c) Lavumisa or: d) Mahamba, e) Sandlane, f) Ngwenya, g) Bulembu and h) Matsamo or through the Mozambique/Zimbabwe border post at: i) Mutare or: j) Espungabera and k) Cochemane. ZAMBIA: Tourists and their personal effects on tours into and through the Republic of Zambia. 1. From a point within the Republic of South Africa touring or transiting within the Republic of Zambia via the RSA/Zimbabwe border at: a) Beit Bridge, touring or transiting through Zimbabwe to the Zimbabwe/Zambia border post at: b) Chirundu or: c) Kariba, d) Kazungula and e) Victoria Falls, or via the RSA/Botswana border post at: f) Ramatlabama or: g) Skilpadshek, h) Kopfontein, i) Grobler's Bridge, j) Stockpoort and k) Pontdrift touring or transiting through the Republic of Botswana to the Botswana/Zambia border at: 1) Kazungula, or through the Botswana/Zimbabwe border post at: m) Kazungula Road or: n) Padamatenga and o) Plumtree. 2. From a point within the Republic of Zambia to a point within the Republic of South Africa via the Zambia/Zimbabwe border post at: a) Chirundu or: b) Siavonga, c) Livingstone and d) Kazungula in transit or touring through the Republic of Zimbabwe to the Zimbabwe/RSA border post at: e) Beit Bridge, or in transit or touring through the Republic of Zimbabwe to the Zimbabwe/Botswana border post at: f) Ramokawebana or: g) Padamatenga and h) Kazungula Road, in transit or touring through the Republic of Botswana to the Botswana/RSA border post at: i) Pontdrift or: j) Martin's Drift, k) Parr's halt, l) Tlokweng, m) Pioneer Gate and n) Ramatlabama or through the Zambia/Botswana border post at: o) Kazungula Ferry. MALAWI: Tourists and their personal effects touring or transiting through the Republic of Malawi. 1. From a point within the Republic of South Africa to a point within the Republic of Malawi via the RSA/Zimbabwe border at a) Beit Bridge in transit or touring through Zimbabwe to the Zimbabwe/Mozambique border at: b) Nyamapanda or: c) Mt Selinda d) Mutare and e) Sango, in transit or touring through Mozambique to the Mozambique/Malawi border at: f) Zobue or: g) Milange, h) Ulongwe and i) Mandimba, or from a point within the RSA to the RSA/Mozambique border post at: j) Lebombo touring or transiting through Mozambique to the Mozambique/Malawi border post at: k) Zobue, or to the RSA/Swaziland border post at: l) Border Gate or: m) Jeppe's Reef, n) Josefsdal, o) Oshoek, p) Nerston q) Mahamba or r) Golela touring or transiting through Swaziland to the Swaziland/Mozambique border post at: s) Lomahasha or t) Goba Fronteira in transit to the Mozambique/Malawi border post at u) Zobue. 2. From a point within the Republic of Malawi to a point within the Republic of South Africa via the Malawi/Mozambique border post at: a) Mwanza, touring or transiting Mozambique to the Mozambique/RSA border post at: b) Ressano Garcia, touring or transiting Mozambique to the Mozambique/Zimbabwe border post at c) Cochemane or: d) Chicualacuala, e) Espungabera and f) Machipanda, touring or transiting Zimbabwe to the Zimbabwe/RSA border at g) Beit Bridge or from Mwanza to the Mozambique/Swaziland border post at h) Lomahasha or i) Mhlumeni, touring or transiting Swaziland to the Swaziland/RSA border post at: j) Mananga or: k) Matsamo, l) Bulembu, m) Ngwenya, n) Sandlane, o) Mahamba and p) Lavumisa. NOTE: Subject to the condition that no scheduled inter-city or inter-town services may be operated in terms of this permit.

O.P. 582084(2) MNQUNYELWA DAVID MKHIZE I.N. 5207095679086(3) Regions: Republic of South Africa/Mozambique (4) C/O BOKSBURG CROSS BORDER TAXI ASSOCIATION ROOM 12/13 DE VRIES CORNER 260 COMISSIONER STREET BOKSBURG 1460(5) **New Permit** (6) 1 x 23 passenger Midi-Bus(7) Taxi passengers and their personal effects from Market Street Taxi Rank in Boksburg onto R21, onto N12 pass Benoni, Springs, Delmas, Ogies, Witbank, N4 Middelburg, Belfast, Machadodorp, Waterval Boven, Ngodwana, Nelspruit, Kaapmuiden, Hectorspruit, Malelane and Komatipoort through the RSA/Mozambique border at Lebombo/Ressano Garcia border post pass Ressano Garcia, Matola, Marraquene, Manhica, Chissano, Xai-Xai, Chidenguele, Madender, Zandamela, Quissico, Inharrime, Cumbana, Lundela, Inhambane, Maxixe, Marombene, Massinga, Inguana, Inhafenga, Mavenga Save, Nhachengue, Cheline, Mapinhane, Vilanculos, Pambara, Macovane, Mavanga, Chiboma, Inchope, Nhamatanda, Tica and Dondo to Beira Taxi Rank Manhica Sofala in Rep Mozambique. Return via the same route in reverse. Subject to the condition that on the forward journey

passengers may be picked up from Market Street Taxi Rank in Boksburg and set down at Beira Taxi Rank in Mozambique and that on the return journey passengers may be picked up from Beira Taxi Rank in Mozambique and set down at Market Street Taxi Rank in Boksburg. No intermediate passengers may be conveyed on the route.

O.P. 582085(2) GONHI K I.N. 402502BFL0006(3) Regions: Republic of South Africa/Zimbabwe (4) C/O BOKSBURG CROSS BORDER TAXI ASSOCIATION ROOM 12/13 DE VRIES CORNER 260 COMISSIONER STREET BOKSBURG 1460(5) **New Permit** (6) 1 x 17 passenger Midi-Bus(7) Taxi Passengers and their personal effects from Market Street Taxi Rank in Boksburg onto R21, onto N1 pass Pretoria, Hammanskraal, Modimolle, Mookgophong and Polokwane, onto N1 pass Makhado and Musina through the RSA/Zimbabwe Border at Beit Bridge border post onto A4 pass Bubi, Runde, Ngundu, Masvingo, Chiredzi, Birchenough, Mutare to Chipinge Taxi Rank in Zimbabwe. Return via the same route in reverse. Subject to the condition that on the forward journey passengers will only be picked up from Market Street Taxi Rank in Boksburg and set down at Chipinge Taxi Rank in Zimbabwe and that on the return journey passengers will only be picked up from Chipinge Taxi Rank in Zimbabwe and set down at Market Street Taxi Rank in Boksburg. No intermediate passengers may be conveyed on route.

O.P. 582199(2) SIBIYA Z I.N. 7202086125080(3) Regions: Republic of South Africa/Mozambique (4) 7263 SONWABA PARK KATLEHONG 1432(5) **New Permit** (6) 1 x 16 passenger Micro bus (7) Taxi Passengers and their personal effects from Natalspruit Hospital, Katlehong, Taxi Rank into Khumalo Road, Blackreef Road, left into Heidelberg Road, into Brakpan Road, pass Carnival City, turn left into Benoni Road, pass Benoni, turn right onto the N12 pass Delmas, Ogies, Witbank, onto the N4 Highway pass Middelburg, Wonderfontein, Belfast, Machadodorp, Watervalboven, Ngodwana, Nelspruit, Kaapmuiden, Malelane and Komatipoort to the RSA/Mozambique Border at Lebombo/Ressano Garcia border post onto the N4 pass Maputo, Palmeira, Xinavane, Macia, Xai-Xai to Chokwe Taxi Rank. Return via the same route in reverse. Subject to the condition that on the forward journey passengers may be picked up from Natalspruit Hospital, Katlehong Taxi Rank and set down at the Chokwe Taxi Rank in Mozambique and set down at the Natalspruit Hospital Katlehong Taxi Rank Katlehong Taxi Rank. No intermediate passengers may be conveyed on the route.

O.P. 582467(2) DOZ AIRLINE CC I.N. 200823628623(3) Regions: Republic of South Africa/Transit Zimbabwe/Zambia (4) NO 3 THE CRESCENT MORNINGSIDE JOHANNESBURG 2191(5) New Permit (6) 1 x 63 passenger Bus (Single Deck)(7) Passengers on a particular bus route and their personal effects from Fleet Africa Cross-Border Bus Rank, Newtown Johannesburg onto the N1 North pass Pretoria, Mantsole, Zebediela, Mokopane, Polokwane, Makhado and Musina to the RSA/Zimbabwe Border at Beit Bridge Border Post onto the A6 pass Bubi, Runde, Shurugwi, Gweru, Kwekwe, Kadoma, Chinhoyi to the RSA onto the A8 pass Hwange to the Zimbabwe/Zambia Border at Chirundu border post pass Kafue, Chilanga, Kabwe, Kapiri and Ndola to Kitwe, Kaunda Square. Return via the same route in reverse. Subject to the condition that on the forward journey passengers may be picked up from Fleet Africa Cross-Border Bus Rank, Newton Johannesburg and set down at Kitwe, Kaunda Square, Zambia and that on the return journey passengers will be picked up from Kitwe, Kaunda Square and set down at Fleet Africa Cross-Border Bus Rank, Newtown Johannesburg. No intermediate passengers may be conveyed on the route. Timetable: Forward Journev: D 08:00 Johannesburg, Fleet Africa Cross-Border Bus Rank, Newtown Pretoria Mantsole Weigh Bridge Zebediela Mokopane Polokwane Musina A 16:00 Beit Bridge border post RSA D 20:00 Beit Bridge border post Zimbabwe Bubi Runde Sirugwi Gweru Kwekwe Kadoma

Chegutu Chinhoyi Karoi Chirundu border post Kafue Chilanga Lusaka Kabwe Kapiri Mposhi Ndola A 22:00 Kitwe Return Journey: D 06:00 Kitwe

Ndola

```
Kapiri Mposhi
        Kabwe
D 11:00 Lusaka
        Chilanga
        Kafue
A 14:00 Chirundu border post
D 16:00 Chirundu border post
        Karoi
        Chinhoyi
        Chegutu
Kadoma
        Kwekwe
        Gweru
        Sirugwi
        Runde River
        Bubi
A 01:30 Beit Bridge border post
D 05:00 Beit Bridge border post
        Musina
        Polokwane
        Mokopane
        Zebediela
        Mantsole Weigh Bridge
        Pretoria
A 10:00 Johannesburg, Fleet Africa Cross-Border Bus Rank, Newtown
```

APPLICATIONS CONCERNING OPERATING LICENCES

Particulars in respect of applications concerning operating licences and permits (as submitted to the respective Provincial Regulatory Entities/Operating Licensing Boards or the National Public Transport Regulator) indicating, firstly, the reference number, and then—

- (a) the name of the applicant;
- (b) the place where the applicant conducts his/her/its business or wishes to conduct such business, as well as his/her/its postal address;
- (c) the nature of the application, that is whether it is an application for-
 - (i) the granting of an operating licence;
 - (ii) the granting of additional authority;
 - (iii) the amendment of a route;
 - (iv) the amendment of a time-table;
 - (v) the amendment of tariffs;
 - (vi) the transfer of an operating licence or permit;
 - (vii) the change of the name of the undertaking concerned;
 - (viii) an additional vehicle with existing authorisation; or,
 - (ix) the conversion of a permit to an operating licence (conversion from radius/area based permit to route specific operating licence in case of a minibus taxi-type or scheduled service);

as well as, in the case of an application contemplated in (ii) to (ix)-

- (x) the number of the operating licence or permit concerned.
- (d) the number and type of the vehicle or vehicles, including the passenger carrying capacity of the vehicle or vehicles involved in the application;
- (e) the nature of the public transport or proposed public transport; and
- (f) the points between or the route or routes along or the area or areas within which the public transport is conducted or the proposed public transport is to be conducted,

where any of (a) to (f) above are applicable, are published below in terms of section 59 of the National Land Transport Act, 2009 (Act No. 5 of 2009).

In terms of regulation 17 (4) of the National Land Transport Regulations, 2009, written representations supporting or opposing these applications must be lodged by hand with, or sent by registered post, electronic mail (e-mail) or fax to, the Provincial Regulatory Entity/Operating Licensing Board concerned/Public Transport Regulatory Entity, in quadruplicate and lodged by hand with, or sent by registered post, e-mail or fax to, the applicant at his/her/its advertised address [see (b) above], in single copy, within 21 (twenty-one) days from the date of this publication.

AANSOEKE AANGAANDE BEDRYFSLISENSIES

Besonderhede ten opsigte van aansoeke om bedryfslisensies en permitte (soos by die onderskeie Provinsiale Reguleringsentiteite/Bedryfslisensierade of die Nasionale Openbare Vervoerreguleerder), met aanduiding van, eerstens die verwysingsnommer, en dan-

- (a) die naam van die aansoeker;
- (b) die plek waar die aansoeker sy/haar besigheid dryf of wil dryf, asook sy/haar posadres;
- (c) die aard van die aansoek, dit wil sê of dit 'n aansoek is om-
 - (i) die toestaan van 'n bedryfslisensie;
 - (ii) die toestaan van bykomende magtiging;
 - (iii) die wysiging van 'n roete;

- (iv) die wysiging van 'n tydtafel;
- (v) die wysiging van tariewe;
- (vi) die oordrag van 'n bedryfslisensie of permit;
- (vii) die verandering van die naam van die betrokke onderneming;
- (viii) 'n bykomende voertuig met bestaande magtiging; of
- (ix) die omskakeling van 'n permit in 'n bedryfslisensie (omskakeling van radius/gebiedgebaseerde permit na roetespesifieke bedryfslisensie in die geval van 'n minibus taxitipe of geskeduleerde diens);

asook in die geval van 'n aansoek in (ii) tot (ix) bedoel-

- (x) die nommer van die betrokke bedryfslisensie of permit;
- (d) die getal en tipe voertuig of voertuie, met inbegrip van die passasierdravermoë van die voertuig of voertuie wat by die aansoek betrokke is;
- (e) die aard van die openbare vervoer of voorgenome openbare vervoer; en,
- (f) die punte waartussen, die roete of roetes waaroor, of die gebied of geiede waarbinne die openbare vervoer of voorgestelde openbare vervoer onderneem word of staan te word,

waar enige van (a) tot (f) hierbo van toepassing is, word ingevolge artikel 59 van die Wet op Nasionale Landvervoer, 2009 (Wet No. 5 van 2009), hieronder gepubliseer.

Ingevolge regulasie 17 (4) van die Nasionale Landvervoerregulasies, 2009, moet skriftelike vertoë ter ondersteuning of bestryding van hierdie aansoeke, binne 21 (een-en-twintig) dae vanaf die datum van hierdie publikasie, in viervoud, óf per hand ingedien word by, óf per geregistreerde pos gestuur word aan, die betrokke Provinsiale Reguleringsentiteit/Bedryfslisensieraad of die Nasionale Openbare Vervoerreguleerder en in enkelvoud óf per hand ingedien word óf per geregistreerde pos gestuur word aan die aansoeker by sy gepubliseerde adres [kyk (b) hierbo].

JOHANNESBURG

Address to which representations must be submitted: The Secretary, Local Road Transportation Board, Private Bag X12, Johannesburg, 2000, and the respective applicant.

Adres waarheen vertoë gerig moet word: Die Sekretaris, Plaaslike Padvervoerraad, Privaat Sak X12, Johannesburg, 2000, en die betrokke applikant.

Full particulars in respect of each application are open to inspection at the Local Road Transportation Board's office.

Volle besonderhede ten opsigte van elke aansoek lê ter insae by die Plaaslike Padvervoerraad se kantoor.

		2012/05/15	to/tot	:	2012/05/15
from/van	:	G539	to/tot	:	G539

OP.8336005. (2) MAKENA MJ ID NO 5501015890082. (3) DISTRICT: PRETORIA. POSTAL ADDRESS: P O BOX 30033, SUNNYSIDE, SUNNYSIDE, 0132. (4) NEW APPLICATION. (5) 1 X 4 PASSENGERS. (6) THE CONVEYANCE OF TAXI PASSENGERS. (7) AUTHORITY: THE CONVEYANCE: METERED TAXI SERVICE. NATIONAL ROUTE CODE: POADD DOUTE CODE: NATIONAL ROUTE CODE: BOARD ROUTE CODE: 2110559 AREA OF OPERATION: MUNICIPAL BOUNDARY OF THE CITY OF TSHWANE AND O.R. TAMBO DESTINATION: TO ANY WHERE IN THE REPUBLIC OF SOUTH AFRICA. ORIGIN: THE OPERATOR SHALL BE ENTITLED TO COMMENCE HIS/HER JOURNEY FROM THE HOLDING AREA AT ACARDIA (CNR. WESSELS AND PARK STREETS) IN PRETORIA AREA. DESCRIPTION: MAY STAND FOR HIRE AT A RANK AS DEFINED ABOVE AND IS AVAILABLE FOR HIRE BY HAILING, BY TELEPHONE OR BY ANY OTHER COMMUNICATION IN THE TCHWAME ADEA TSHWANE AREA. TIME-TABLE: NOT APPLICABLE TIME-TABLE: NOT APPLICABLE SERVICE CONDITIONS IMPOSED BY THE BOARD: 1. THIS OPERATING LICENSE IS SUBJECT TO ALL THE RELEVANT PROVISIONS OF THE GAUTENG PUBLIC PASSENGER ROAD TRANSPORT ACT 7 OF 2001, THE GAUTENG PUBLIC PASSENGER ROAD TRANSPORT REGULATIONS OF 2002, THE NATIONAL LAND TRANSPORT TRANSITION ACT 22 OF 2000, NATIONAL ROAD TRAFFIC ACT 93 OF 1996, REGULATIONS IN TERMS OF NATIONAL ROAD TRAFFIC ACT, 1996 AND ALL THE RELEVANT LOCAL AUTHORITIES' BY-LAWS WITHIN THE APPLICANT'S AREA OF OPERATION. 2. A VALID CERTIFICATE OF FITNESS (COF) MUST BE SUBMITTED TO THE BOARD ON ANNUAL BASIS, THAT IS, ONE YEAR FROM THE DATE OF ISSUE. 3. THE PERMIT HOLDER SHALL HAVE PUBLIC PASSENGER LIABILITY INSURANCE TO THE VALUE DETERMINED BY THE BOARD, WHICH SHALL BE VALID FOR THE DURATION OF THE OPERATING LICENSE AND WHICH SHALL BE AVAILABLE IN THE VEHICLE AT ALL TIMES. 4. THE DESTINGUISHING MARK ISSUED WITH THE OPERATING LICENSE OR ANY TIME THEREAFTER MUST BE DISPLAYED ON THE VEHICLE AT ANY TIME IN THE MANNER DEPERD J. THE DRIVER OF THE VEHICLE MUST BE IN POSSESSION OF A VALID PROFFESSIONAL DRIVING PERMIT (PRDP). 6. THE OPERATOR IS ALLOWED TO OPERATE A PUBLIC TRANSPORT SERVICE BY MEANS OF A MOTOR VEHICLE WHICH IS DESIGNED, OR LAWFULLY ADAPTED, IN COMPLIANCE WITH THE NATIONAL ROAD TRAFFIC ACT, (ACTNO.93 OF 1996), TO CARRY FEWER THAN 05 SEATED PERSONS, INCLUDING THE DRIVER, WHERE THAT VEHICLE: (A) IS EQUIPPED WITH A SEALED METER CALIBRATED TO THE SPECIFIC VEHICLE IN USE, IN GOOD WORKING ORDER, FOR THE PURPOSE OF DETERMINING THE FARE PAYABLE (B) IS AVAILABLE FOR HIRING BY HAILING OTHERWISE STAND FOR HIRE AT A RANK AS IT IS DEFINED ABOVE. (C) RANK / HOLDING PLACE. (D) EQUIPPED. 7. METERED TAXIS MAY JEAUNE (D) EQUIPPED.
7. METERED TAXIS MAY LEAVE THEIR DEFINED AREAS OF OPERATION IF:
> THEY CARRY THE SAME PASSENGERS TO AND FROM THEIR DESTINATIONS OR IF
> THE TAXIS RETURNS EMPTY.
8. THE VEHICLE MUST BE MARKED IN THE PRESCRIBED MANNER.
9. THE VEHICLE THAT WAS APPROVED FOR THE OPERATIONS SHALL NOT BE ALTERED
WITHOUT THE BOARD'S APPROVAL.
10. A METERED TAXI MAY BE OPERATED AT A FARE NOT DETERMINED BY THE METER
IF THE FARE FOR THE PARTICULAR JOURNEY IS AGREED BEFORE THE JOURNEY BEGINS.
11. THE AUTHORITY AND CONDITIONS CONTAINED HEREIN MAY BE REVIEWED AT ANY TIME NOTE: THESE CONDITIONS MUST BE DISPLAYED WITHIN THE VEHICLE AT ALL TIMES. OP.8376414. (2) NKOSI AM ID NO 5902035412081. (3) DISTRICT: WONDERBOOM. POSTAL ADDRESS: 1033 BLOCK JJ, SOSHANGUVE, 0152. (4) CHANGE OF PARTICULARS, PERMIT NO. 7024915/0 FROM NKOSI AM (33 X PASSENGERS, DISTRICT: WONDERBOOM). (5) 1 X 33 PASSENGERS. (6) THE CONVEYANCE OF OTHER. (7) AUTHORITY: Permit No. 7024915/0 EROM SOCHAOCIMUE TO LAUDIUM (IACADANDA DETMARY WITH SIDE DETMARY AND DETWARY FROM SOSHANGUVE TO LAUDIUM (JACARANDA PRIMARY, HILL-SIDE PRIMARY AND RETURN. ON CONDITION THAT THE DRIVER SHALL IN HIS/HER POSSESSION CARRY A VALID PASSENGER LIABILITY INSURANCE. OP.8378535. (2) NGWETJANA LA ID NO 5004295355082. POSTAL ADDRESS: 7212 SECTION U, MAMELODI WEST, TSHWANE, 0122. (4) TRANSFER OF PERMIT, PERMIT NO. 7037498/0 FROM CHIDI MA (5 X PASSENGERS, DISTRICT: PRETORIA). (7) AUTHORITY AS IN LAST MENTIONED PERMIT(S). OP.8379418. (2) LETSHWENE GS ID NO 7301185677080. (3) DISTRICT: PRETORIA. POSTAL ADDRESS: 172 TSAMMA STREET, DOORNPOORT, PRETORIA, 0186. (4) NEW APPLICATION. (5) 1 X 9 PASSENGERS. (6) THE CONVEYANCE OF OTHER. (7) AUTHORITY: AUTHORITY: THE CONVEYANCE OF: TOURIST SERVICE: NATIONAL ROUTE CODE: BOARD ROUTE CODE: 8945525

DESTINATION: TO ALL TOURIST ATTRACTIONS WITHIN THE REPUBLIC OF SOUTH AFRICA. ORIGIN: FROM POINTS WITHIN GAUTENG DESCRIPTION: TOURIST AND THEIR PERSONAL EFFECTS FROM POINTS WITHIN GAUTENG TO TOURIST ATTRACTIONS WITHIN THE REPUBLIC OF SOUTH AFRICA AND RETURN. TIME TABLES: ON PRE-ARRANGED TRIPS SERVICE CONDITIONS IMPOSED BY THE BOARD: 1. THIS OPERATING LICENCE IS SUBJECT TO ALL THE RELEVANT PROVISIONS OF THE GAUTENG PUBLIC PASSENGER ROAD TRANSPORT ACT 7 OF 2001, THE GAUTENG PUBLIC PASSENGER ROAD TRANSPORT REGULATIONS OF 2002, THE NATIONAL LAND TRANSPORT TRANSITION ACT 22 OF 2000, NATIONAL ROAD TRAFFIC ACT 93 OF 1996, REGULATIONS IN TERMS OF NATIONAL ROAD TRAFFIC ACT, 1996 AND ALL BY-LAWS RELEVANT TO THE LOCAL AUTHORITIES WHERE THE OPERATOR OPERATES. 2. A VALID CERTIFICATE OF FITNESS (COF) MUST BE SUBMITTED TO THE BOARD SUCH ACERTIFICATE SHALL BE RE-EVALUATED ANNUALLY. 3. THE PERMIT HOLDER SHALL HAVE PUBLIC PASSENGER LIABILITY INSURANCE IN SUCH AMOUNTS AS DETERMINED BY THE BOARD, WHICH SHALL BE VALID FOR THE DURATION OF THE PERIOD OF THE OPERATING LICENCE AND WHICH SHALL BE AVAILABLE IN THE VEHICLE FOR INSPECTION AT ALL TIMES.THE DISTINGUISHING MARK ISSUED WITH THE OPERATING LICENCE MUST BE DISPLAYED ON THE VEHICLE AT ALL TIMES IN THE MANNER PRESCRIBED 4. THE DRIVER OF THE VEHICLE MUST BE IN POSSESSION OF A VALID PROFESSIONAL DRIVING PERMIT (PRDP). TIME TABLES: ON PRE-ARRANGED TRIPS ALL TIMES IN THE MANNER PRESCRIBED
4. THE DRIVER OF THE VEHICLE MUST BE IN POSSESSION OF A VALID PROFESSIONAL DRIVING PERMIT (PRDP).
5. NO DAILY SCHEDULED SERVICES OPERATING IN ACCORDANCE WITH A TIMETABLE WILL BE UNDERTAKEN BY THE HOLDER OF THIS OPERATING LICENCE IN TERMS OF THIS AUTHORITY FROM ANY POINT REFERRED TO IN THE SAID AUTHORITY TO ANY OTHER POINT REFERRED TO HEREIN.
6. THE TOURIST/S TRAVEL IN A GROUP AND ALL TOURIST COMPRISING SUCH A GROUP SHALL EMBARK AND DISEMBARK AS A GROUP AT THE SAME POINT NOT WITHSTANDING THAT THE POINT OF EMBARKING MAY DIFFER FROM DISEMBARKING
7. WHEN TOURIST/S ARE CONVEYED THE DRIVER OF THE VEHICLE TO WHICH THIS OPERATING LICENCE RELATES OR ANY OTHER PERSON ACCOMPANYING THE TOURIST, FURNISHES SUCH TOURIST WITH INFORMATION OR COMMENTS WITH REGARD TO ANY MATTER, SUCH DRIVER OR SUCH OTHER PERSON MUST BE REGISTERED AS A TOURIST GUIDE FOR THE RELEVANT GEOGRAPHICAL AREA IN WHICH THE CONVEYANCE TAKES PLACE OR BE REGISTERED AS A SPECIALIST TOUR GUIDE (SECTION 21 OF THE TOURISTS ACT) TOUR GUIDE APPROPRIATE TO THAT AREA OR RELEVANT MATTER. (IN THE CASE OF A VEHICLE TRANSPORTING LESS THAN NINE PASSENGERS THE DRIVER CAN ALSO ACT AS THE TOUR GUIDE PROVIDED THAT HE/SHE IS QUALIFIED TO DO SO).
8. THE VEHICLE THAT WAS APPROVED FOR THE OPERATIONS MAY NOT BE ALTERED WITHOUT BOARDES APPROVAL.
9. THE AUTHORITY AND CONDITIONS CONTAINED HEREIN MAY BE REVIEWED AT ANY TIME. TIME. NOTE: THESE CONDITIONS MUST BE DISPLAYED WITHIN THE VEHICLE OP.8379973. (2) INGWENYAMA TOURS & SHUTTLE CC ID NO 200709359223. (3) DISTRICT: PRETORIA. POSTAL ADDRESS: 23084 EXT 4, MAMELODI EAST, RETHABILE, 0122. (4) NEW APPLICATION. (5) 1 X 5 PASSENGERS. (6) THE CONVEYANCE OF OTHER. (7) AUTHORITY: THE CONVEYANCE OF: CHARTER TYPE SERVICE: NATIONAL ROUTE CODE: BOARD ROUTE CODE: 8931685 DESTINATION: TO POINTS WITH A COMMON DESTINATION WITHIN THE BOUNDARIES OF THE REPUBLIC OF SOUTH AFRICA AND BACK TO POINTS WITHIN THE PROVINCE OF GAUTENG ORIGIN: FROM POINTS SITUATED WITHIN THE PROVINCE OF GAUTENG DESCRIPTION: TRIPS MUST BE BETWEEN POINTS SITUATED WITHIN THE PROVINCE OF GAUTENG TO POINTS WITH A COMMON DESTINATION WITHIN THE BOUNDARIES OF THE REPUBLIC OF SOUTH AFRICA AND THE SAME GROUP BACK TO THE STARTING POINTS MITHIN THE PROVINCE OF GAUTENG TIME-TABLES: PRE-ARRANGED TRIPS SERVICE CONDITIONS IMPOSED BY THE BOARD: 1. THIS OPERATING LICENCE IS SUBJECT TO ALL THE RELEVANT PROVISIONS OF THE GAUTENG PUBLIC PASSENGER ROAD TRANSPORT ACT 7 OF 2001, THE GAUTENG PUBLIC PASSENGER ROAD TRANSPORT REGULATIONS OF 2002, THE NATIONAL LAND TRANSPORT TRANSITION ACT 22 OF 2000, NATIONAL ROAD TRAFFIC ACT 93 OF 1996, REGULATIONS IN TERMS OF NATIONAL ROAD TRAFFIC ACT, 1996 AND ALL BY-LAWS RELEVANT TO THE LOCAL AUTHORITIES WHERE THE OPERATOR OPERATES. 2. A VALID CERTIFICATE OF FITNESS (COF) MUST BE SUBMITTED TO THE BOARD ON AN ANNUAL BASIS ONE YEAR FROM THE DATE OF ISSUE. 3. THE VEHICLE THAT WAS APPROVED FOR THE OPERATIONS MAY NOT BE ALTERED WITHOUT BOARD'S APPROVAL 4. THE PERMIT HOLDER SHALL HAVE PUBLIC PASSENGER LIABILITY INSURANCE IN SUCH AMOUNTS AS DETERMINED BY THE BOARD, WHICH SHALL BE VALID FOR THE DURATION OF THE PERIOD OF THE OPERATING LICENCE AND WHICH SHALL BE AVAILABLE IN THE VEHICLE FOR INSPECTION AT ALL TIMES. 5. THE DISTINGUISING MARK ISSUED WITH THE OPERATING LICENSE MUST BE DISPLAYED ON THE VEHICLE AT ALL TIMES IN THE MANNER PRESCRIBED. WITHIN THE PROVINCE OF GAUTENG

6. THE DRIVER OF THE VEHICLE MUST BE IN POSSESSION OF A VALID PROFESSIONAL DRIVING PERMIT (PRDP).
7. THIS SERVICE IS FOR THE CONVEYANCE OF GROUPS OF PASSENGERS ON PRE-ARRANGED TRIPS INCLUDING SPECIAL EVENTS WITH A CHAUFFER DRIVEN VEHICLE.
8. A SPECIAL EVENT MEANS A CULTURAL, MARRIAGE, FUNERALS, RELIGIOUS, SPORTING (SUPPORTERS OR PARTICIPANTS), RECREATIONAL EVENT, OR ANY ENTERTAINMENT, CONFERENCE, EXHIBITION OR SHOW, WHICH IS TO OCCURE OR TO BE HELD ON A SPECIFIC DAY OR A NUMBER OF SPECIFIC CONSECUTIVE DAYS AT A PREDETERMINED VENUE OR VENUES;
9. IN THE CASE OF A LONG DISTANCE SERVICE THE HOLDER MUST KEEP IN THE VEHICLE AND COMPLETE A PASSENGER LIST AS PRESCRIBED. (NAME OF PASSENGER, CONTACT PERSON, CONTACT NUMBER AND ADDRESS)
10.THE AUTHORITY AND CONDITIONS CONTAINED HEREIN MAY BE REVIEWED AT ANY TIME. THE DRIVER OF THE VEHICLE MUST BE IN POSSESSION OF A VALID PROFESSIONAL TIME. NOTE: THESE CONDITIONS MUST BE DISPLAYED WITHIN THE VEHICLE. OP.8387313. (2) NETSHIENEULU HD ID NO 7507225881082. (3) DISTRICT: PRETORIA. POSTAL ADDRESS: 1519 CULTURA PARK, BRONKHORSTSPRUIT, BRONKHORSTSPRUIT, 1020. (4) NEW APPLICATION. (5) 1 X 14 PASSENGERS. (6) THE CONVEYANCE OF OTHER. (7) AUTHORITY: THE CONVEYANCE OF: EDUCATION AND CHARTER SERVICE: NATIONAL ROUTE CODE: BOARD ROUTE CODE: 8945455 DESTINATION:TO CLEVER KIDZ ACADEMY AT PRETORIA UNDER TSHWANE METROPOLITAN AREA. AREA. ORIGIN: FROM BRONKHORSTSPRUIT. DESCRIPTION: EDUCATION SERVICES IS SPECIFICALLY FOR THE CONVEYANCE OF LEARNERS, STUDENTS, PRE-SCHOOL CHILDREN, AND SUPERVISORS BETWEEN PLACES OF RESIDENCE (THEIR) AND EDUCATION, INSTITUTIONS. TIME-TABLES: THE SCHEDULES FOR THIS SERVICE IS AS FOLLOWS: DEPARTURE TIMES: 06H15 AM AND 07H30 AM. RETURN TIMES: 14H00 FM AND 17H00 FM. DETAILED POUTE DESCRIPTION. 11HE-1ABLEDS: 1HE SCHEDUBED FOR INTS DERVICE 15 AD FOLLOWS. DEPARTURE TIMES: 06115 AM AND 07H30 AM. RETURN TIMES: 14H00 PM AND 07H30 AM. RETURN TIMES: 14H00 PM AND 17H00 PM. DETAILED ROUTE DESCRIPTION: STARTING FROM HOUSE 1519 IN CULTURA PARK AT NAN HUA STREET AND PICK UP LEARNER AT KAUN YIN STREET AT CORNER OF NAN HUA AND KAUN YIN AND KAUN MING AT 06:15, MOVE TO BRONKHORSTSPRUIT TOWN THROUGH KRUGER STREET AND PICK LEARNERS AT CORNER KRUGER STREET AND BEN DU TOIT AND FILICITAS BEHIND SHOPRITE AT LISLULIA COURT AT 06:30 AND 06:35 AND THEN TURN TO ALLAN STREET FROM 06:35 AND MOVE TO THE RIGHT TO COLLECT THE LEARNER AT HOUSE 27 AND 12 AT ALLAN STREET AT 06:45 AND TURN TO LEFT TO CHURCH STREET 104 AND COLLECT LEARNERS AT THE FOLLOWING HOUSES, 104 AT SANNELBLOM STREET AND TURN RIGHT TO DANLILIA 18 ANT 07:10 AND COLLECT LEARNER AT THE HOUSE AND AT 07:15 MOVE TO PROTEA STREET AT 00S STREET HOUSE 3, CORNER VILLET AT ROOS, CORNER ZINNIA AND ROSS AT 07:15 AND TURN RIGHT AND JOIN KRISTAN STREET AND COLLECT LEARNERS AT KRISTAN STREET AT 07:30, ZITHOBENI, RETHABISENG AND NKANGALA ARE COLLECT LEARNERS AT ROOS STREET AT 07:30, ZITHOBENI, RETHABISENG AND NKANGALA ARE COLLECTED FROM TAXI RANK AT 06:00 AND IN THE RETENOON THE FIRST GROUP IS TAKE FROM MADELIET STREET AT 07:30, ZITHOBENI, RETHABISENG AND NKANGALA ARE COLLECTED FROM TAXI RANK AT 06:00 AND IN THE RELEVANT PROVISIONS OF THE GAUTENG FUBLIC PASSENGER ROAD TRANSPORT ACT 7 07 2001, THE GAUTENG PUBLIC PASSENGER ROAD TRANSPORT REGULATIONS OF 2002, THE NATIONAL LAND TRANSPORT TRANSITION ACT 22 OF 2000, NATIONAL ROAD TRAFFIC ACT 93 OF 1996, REGULATIONS IN TERMS OF NATIONAL ROAD TRAFFIC ACT, 1996 AND ALL BAY LAWS RELEVANT TO THE LOCAL AUTHORITIES WHERE THE OPERATOR OPERATES. 4. ALLID CERTIFICATE OF FITNESS (COF) MUST BE SUBMITTED TO THE BOARD SUCH A CERTITICATE SHALL BE RE-EVALUATED ANNUALLY. 3. THE PERMIT HOLDER SHALL HAVE PUBLIC PASSENGER LIABILITY INSURANCE IN SUCH AMOUNTS AS DETERMINED BY THE BOARD, WHICH SHALL BE AVALLADE IN THE VEHICLE FOR INSPECTION AT ALL TIMES. DRIVING PERMIT (PRDP) 6. THE OPERATOR IS AL 6. THE OPERATOR IS ALSO ALLOWED TO TRANSPORT INDIVIDUALS OR GROUPS OF PASSENGERS (LEARNERS AND EDUCATORS) ON UNSCHEDULED TRIPS TO AND FROM THEIR EDUCATIONAL INSTITUTION, THAT ARE CONCERNED EXCLUSIVELY WITH EDUCATION-RELATED ACTIVITIES. 7. AT ALL TIMES THE HOLDER OF THIS OPERATING LICENCE MUST KEEP IN THE VEHICLE AND COMPLETE A PASSENGER LIST AS PRESCRIBED. (NAME OF PASSENGER, CONTACT PERSON, CONTACT NUMBER AND ADDRESS). 8. THE VEHICLE THAT WAS APPROVED FOR THE OPERATIONS MAY NOT BE ALTERED WITHOUT BOARDES APPROVAL 9. THE AUTHORITY AND CONDITIONS CONTAINED HEREIN MAY BE REVIEWED AT ANY TIME. NOTE: THESE CONDITIONS MUST BE DISPLAYED WITHIN THE VEHICLE

THE CONVEYANCE OF CHARTER TYPE SERVICE: NATIONAL ROUTE CODE: BOARD ROUTE CODE: 8945454 DESTINATION: TO POINTS WITH A COMMON DESTINATION WITHIN THE BOUNDARIES OF THE REPUBLIC OF SOUTH AFRICA AND BACK TO POINTS WITHIN THE PROVINCE OF GAUTENG ORIGIN: FROM POINTS SITUATED WITHIN THE PROVINCE OF GAUTENG DESCRIPTION: TRIPS MUST BE BETWEEN POINTS SITUATED WITHIN THE PROVINCE OF GAUTENG TO POINTS WITH A COMMON DESTINATION WITHIN THE BOUNDARIES OF THE REPUBLIC OF SOUTH AFRICA AND THE SAME GROUP BACK TO THE STARTING POINTS WITHIN THE PROVINCE OF GAUTENG. WITHIN THE PROVINCE OF GAUTENG. TIME TABLES: PRE-ARRANGED TRIPS 1. THIS OPERATING LICENCE IS SUBJECT TO ALL THE RELEVANT PROVISIONS OF THE GAUTENG PUBLIC PASSENGER ROAD TRANSPORT ACT 7 OF 2001, THE GAUTENG PUBLIC PASSENGER ROAD TRANSPORT REGULATIONS OF 2002, THE NATIONAL LAND TRANSPORT TRANSITION ACT 22 OF 2000,NATIONAL ROAD TRAFFIC ACT 93 OF 1996, REGULATIONS IN TERMS OF NATIONAL ROAD TRAFFIC ACT, 1996 AND ALL BY-LAWS RELEVANT TO THE LOCAL AUTHORITIES WHERE THE OPERATOR OPERATES. 2. A VALID CERTIFICATE OF FITNESS (COF) MUST BE SUBMITTED TO THE BOARD SUCH A CERTIFICATE SHALL BE RE-EVALUATED ANNUALLY. 3. THE VEHICLE THAT WAS APPROVED FOR THE OPERATIONS MAY NOT BE ALTERED WITHOUT BOARDÆS APPROVAL. 4. THE PERMIT HOLDER SHALL HAVE PUBLIC PASSENGER LIABILITY INSURANCE IN WITHOUT BOARDES APPROVAL. 4. THE PERMIT HOLDER SHALL HAVE PUBLIC PASSENGER LIABILITY INSURANCE IN SUCH AMOUNTS AS DETERMINED BY THE BOARD, WHICH SHALL BE VALID FOR THE AVAILABLE IN THE VEHICLE FOR INSPECTION AT ALL TIMES. 5. THE DISTINGUISHING MARK ISSUED WITH THE OPERATING LICENCE MUST BE DISPLAYED ON THE VEHICLE AT ALL TIMES IN THE MANNER PRESCRIBED. 6. THE DRIVER OF THE VEHICLE MUST BE IN POSSESSION OF A VALID PROFESSIONAL DRIVING PERMIT (PRDP). 7. THIS SERVICE IS FOR THE CONVEYANCE OF GROUPS OF PASSENGERS ON PRE-ARRANGED TRIPS INCLUDING SPECIAL EVENTS WITH A CHAUFFER DRIVEN VEHICLE. 8. A ææSPECIAL EVENTÆÆ MEANS A CULTURAL, MARRIAGE, FUNERALS, RELIGIOUS, SPORTING (SUPPORTERS OR PARTICIPANTS), RECREATIONAL EVENT, OR ANY ENTERTAINMENT, CONFERENCE, EXHIBITION OR SHOW, WHICH IS TO OCCUR OR BE HELD ON A SPECIFIC DAY OR A NUMBER OF SPECIFIC CONSECUTIVE DAYS AT A PREDETERMINED VENUE OR VENUES; 9. THE VEHICLE MUST BE MARKED IN THE PRESCRIBED MANNER. 9. THE VEHICLE MUST BE MARKED IN THE PRESCRIBED MANNER. 10. IN THE CASE OF A LONG DISTANCE SERVICE THE HOLDER MUST KEEP IN THE VEHICLE AND COMPLETE A PASSENGER LIST AS PRESCRIBED. (NAME OF PASSENGER, CONTACT PERSON, CONTACT NUMBER AND ADDRESS) THE AUTHORITY AND CONDITIONS CONTAINED HEREIN MAY BE REVIEWED AT ANY TIME. NOTE: THESE CONDITIONS MUST BE DISPLAYED WITHIN THE VEHICLE OP.8387325. (2) SITHOLE MA ID NO 7106106079088. (3) DISTRICT: PRETORIA. POSTAL ADDRESS: ROOM 1 EASTSIDE, PLAZA, BAVIANSPOORT, 0186. (4) NEW APPLICATION. (5) 1 X 23 PASSENGERS. (6) THE CONVEYANCE OF OTHER. (7) AUTHORITY: THE CONVEYANCE OF: CHARTER TYPE SERVICE: NATIONAL ROUTE CODE: BOARD ROUTE CODE: 8945499 DESTINATION: TO POINTS WITH A COMMON DESTINATION WITHIN THE BOUNDARIES OF THE REPUBLIC OF SOUTH AFRICA AND BACK TO POINTS WITHIN THE PROVINCE OF GAUTENG GAUTENG ORIGIN: FROM POINTS SITUATED WITHIN THE PROVINCE OF GAUTENG DESCRIPTION: TRIPS MUST BE BETWEEN POINTS SITUATED WITHIN THE PROVINCE OF GAUTENG TO POINTS WITH A COMMON DESTINATION WITHIN THE BOUNDARIES OF THE REPUBLIC OF SOUTH AFRICA AND THE SAME GROUP BACK TO THE STARTING POINTS WITHIN THE PROVINCE OF GAUTENG TIME-TABLES: PRE-ARRANGED TRIPS SERVICE CONDENTIONS INPOSED DU THE DONDE. TIME-TABLES: PRE-ARRANGED TRIPS SERVICE CONDITIONS IMPOSED BY THE BOARD: 1. THIS OPERATING LICENCE IS SUBJECT TO ALL THE RELEVANT PROVISIONS OF THE GAUTENG PUBLIC PASSENGER ROAD TRANSPORT ACT 7 OF 2001, THE GAUTENG PUBLIC PASSENGER ROAD TRANSPORT REGULATIONS OF 2002, THE NATIONAL LAND TRANSPORT TRANSITION ACT 22 OF 2000,NATIONAL ROAD TRAFFIC ACT 93 OF 1996, REGULATIONS IN TERMS OF NATIONAL ROAD TRAFFIC ACT, 1996 AND ALL BY-LAWS RELEVANT TO THE LOCAL AUTHORITIES WHERE THE OPERATOR OPERATES. 2. A VALID CERTIFICATE OF FITNESS (COF) MUST BE SUBMITTED TO THE BOARD ON AN ANNUAL BASIS ONE YEAR FROM THE DATE OF ISSUE. 3. THE VEHICLE THAT WAS APPROVED FOR THE OPERATIONS MAY NOT BE ALTERED WITHOUT BOARD'S APPROVAL 4. THE PERMIT HOLDER SHALL HAVE PUBLIC PASSENGER LIABILITY INSURANCE IN 4. THE PERMIT HOLDER SHALL HAVE PUBLIC PASSENGER LIABILITY INSURANCE IN SUCH AMOUNTS AS DETERMINED BY THE BOARD, WHICH SHALL BE VALID FOR THE DURATION OF THE PERIOD OF THE OPERATING LICENCE AND WHICH SHALL BE AVAILABLE IN THE VEHICLE FOR INSPECTION AT ALL TIMES. 5.THE DISTINGUISING MARK ISSUED WITH THE OPERATING LICENSE MUST BE DISPLAYED ON THE VEHICLE AT ALL TIMES IN THE MANNER PRESCRIBED. 6. THE DRIVER OF THE VEHICLE MUST BE IN POSSESSION OF A VALID PROFESSIONAL DRIVING DEPENDED DRIVING PERMIT (PRDP).

7. THIS SERVICE IS FOR THE CONVEYANCE OF GROUPS OF PASSENGERS ON PRE-ARRANGED TRIPS INCLUDING SPECIAL EVENTS WITH A CHAUFFER DRIVEN VEHICLE. 8. A SPECIAL EVENT MEANS A CULTURAL, MARRIAGE, FUNERALS, RELIGIOUS, SPORTING (SUPPORTERS OR PARTICIPANTS), RECREATIONAL EVENT, OR ANY ENTERTAINMENT, CONFERENCE, EXHIBITION OR SHOW, WHICH IS TO OCCURE OR TO BE HELD ON A SPECIFIC DAY OR A NUMBER OF SPECIFIC CONSECUTIVE DAYS AT A PREDETERMINED VENUE OR VENUES; 9. IN THE CASE OF A LONG DISTANCE SERVICE THE HOLDER MUST KEEP IN THE VEHICLE AND COMPLETE A PASSENGER LIST AS PRESCRIBED. (NAME OF PASSENGER, CONTACT PERSON, CONTACT NUMBER AND ADDRESS) 10.THE AUTHORITY AND CONDITIONS CONTAINED HEREIN MAY BE REVIEWED AT ANY TIME. TIME. NOTE: THESE CONDITIONS MUST BE DISPLAYED WITHIN THE VEHICLE. OP.8387328. (2) SHADO DRIVING SCHOOL ID NO 200809561123. POSTAL ADDRESS: 11075 MAMELODI EAST, P.O. RETHABILE, PRETORIA, 0122. (4) TRANSFER OF PERMIT, PERMIT NO. 7084756/0 FROM MODIBA ME (22 X PASSENGERS, DISTRICT: PRETORIA). (7) AUTHORITY AS IN LAST MENTIONED PERMIT(S). OP.8387329. (2) SPRINGLIGHTS 1083 ID NO 200108215423. (3) DISTRICT: PRETORIA. POSTAL ADDRESS: 1 NORTHERN PARAMETER, KEMPTON PARK, KEMPTON PARK, 1620. (4) NEW APPLICATION. (5) 3 X 4 PASSENGERS. (6) THE CONVEYANCE OF OTHER. (7) AUTHORITY: CONVEYANCE OF OTHER. (7) AUTHORITY: THE CONVEYANCE OF OTHER. (7) AUTHORITY: THE CONVEYANCE OF: CHARTER SERVICE AND SHUTTLE SERVICE: TYPE OF SEVICES: CHARTER SERVICE: BOARD ROUTE CODE: 8945567 DESTINATION: TO POINTS WITH A COMMON DESTINATION WITHIN THE BOUNDARIES OF THE REPUBLIC OF SOUTH AFRICA AND BACK TO POINTS WITHIN THE PROVINCE OF GAUTENG ORIGIN: FROM POINTS SITUATED WITHIN THE PROVINCE OF GAUTENG DESCRIPTION: TRIPS MUST BE BETWEEN POINTS SITUATED WITHIN THE PROVINCE OF GAUTENG TO POINTS WITH A COMMON DESTINATION WITHIN THE BOUNDARIES OF THE REPUBLIC OF SOUTH AFRICA AND THE SAME GROUP BACK TO THE STARTING POINTS WITHIN THE PROVINCE OF GAUTENG TIME-TABLES: PRE-ARRANGED TRIPS SERVICE CONDITIONS IMPOSED BY THE BOARD: 1. THIS OPERATING LICENCE IS SUBJECT TO ALL THE RELEVANT PROVISIONS OF THE GAUTENG PUBLIC PASSENGER ROAD TRANSPORT ACT 7 OF 2001, THE GAUTENG PUBLIC PASSENGER ROAD TRANSPORT REGULATIONS OF 2002, THE NATIONAL LAND TRANSPORT TRANSITION ACT 22 OF 2000, NATIONAL ROAD TRAFFIC ACT 93 OF 1996, REGULATIONS IN TERMS OF NATIONAL ROAD TRAFFIC ACT, 1996 AND ALL BY-LAWS RELEVANT TO THE LOCAL AUTHORITIES WHERE THE OPERATOR OPERATES. 2. A VALID CERTIFICATE OF FITNESS (COF) MUST BE SUBMITTED TO THE BOARD SUCH ACERTIFICATE SHALL BE RE-EVALUATED ANNUALLY. 3. THE VEHICLE THAT WAS APPROVED FOR THE OPERATIONS MAY NOT BE ALTERED WITHOUT BOARD'S APPROVAL 4. THE PERMIT HOLDER SHALL HAVE PUBLIC PASSENGER LIABILITY INSURANCE IN GAUTENG WITHOUT BOARD'S APPROVAL 4. THE PERMIT HOLDER SHALL HAVE PUBLIC PASSENGER LIABILITY INSURANCE IN SUCH AMOUNTS AS DETERMINED BY THE BOARD, WHICH SHALL BE VALID FOR THE DURATION OF THE PERIOD OF THE OPERATING LICENSE AND WHICH SHALL BE AVAILABLE IN THE VEHICLE FOR INSPECTION AT ALL TIMES. 5. THE DISTINGUISHING MARK ISSUED WITH THE OPERATING LICENCE MUST BE DISPLAYED ON THE VEHICLE AT ALL TIMES IN THE MANNER PRESCRIBED. 6. THE DRIVER OF THE VEHICLE MUST BE IN POSSESSION OF A VALID PROFESSIONAL DEPUNC DEPENT (DEDD) 6. THE DRIVER OF THE VEHICLE MUST BE IN POSSESSION OF A VALID PROFESSIONAL DRIVING PERMIT (PRDP).
7. THIS SERVICE IS FOR THE CONVEYANCE OF GROUPS OF PASSENGERS ON PRE-ARRANGED TRIPS INCLUDING SPECIAL EVENTS WITH A CHAUFFER DRIVEN VEHICLE.
8. A SECIAL EVENT MEANS A CULTURAL, MARRIAGE, FUNERALS, RELIGIOUS, SPORTING (SUPPORTERS OR PARTICIPANTS), RECREATIONAL EVENT, OR ANY ENTERTAINMENT, CONFERENCE, EXHIBITION OR SHOW, WHICH IS TO OCCUR OR BE HELD ON A SPECIFIC DAY OR A NUMBER OF SPECIFIC CONSECUTIVE DAYS AT A PREDETERMINED VENUE OR VENUES;
9. THE VEHICLE MUST BE MARKED IN THE PRESCRIBED MANNER.
10. IN THE CASE OF A LONG DISTANCE SERVICE THE HOLDER MUST KEEP IN THE VEHICLE AND COMPLETE A PASSENGER LIST AS PRESCRIBED. (NAME OF PASSENGER, CONTACT PERSON, CONTACT NUMBER AND ADDRESS)
THE AUTHORITY AND CONDITIONS CONTAINED HEREIN MAY BE REVIEWED AT ANY TIME. NOTE: THESE CONDITIONS MUST BE DISPLAYED WITHIN THE VEHICLE. THE CONVEYANCE OF: SHUTTLE SERVICE: THE CONVEYANCE OF: SHUTTLE SERVICE: NATIONAL ROUTE CODE: NATIONAL ROUTE CODE: BOARD ROUTE CODE: 8945567 DESTINATION: JOHANNESBURG METRO, EKHURULENI METRO AND TSHWANE METRO AREAS. ORIGIN: O.R.TAMBO INTERNATIONAL AIRPORT OR ANY OTHER AIRPORT IN GAUTENG. DESCRIPTION: SHUTTLE SERVICE MEANS A PUBLIC PASSENGER ROAD TRANSPORT SERVICE PROVIDED IN THE FOLLOWING LIMITED AREA: OR.TAMBO INTERNATIONAL AIRPORT IN THE METRPOLITAN AREA OF EKHURULENI AND JOHANNESBURG METROPOLITAN AREA, MIDRAND AND GREATER TSHWANE (PRETORIA) AREA TIME-TABLES: THIS IS AN UNSCHEDULED SERVICE ON DEMAND. AS REFERED TO IN TIME-TABLES: THIS IS AN UNSCHEDULED SERVICE ON DEMAND, AS REFERRED TO IN

SECTION 17 OF THE GPPRTA; GAUTENG PUBLIC PASSENGER ROAD TRANSPORTATION ACT 17 OF 2001. SERVVICE CONDITIONS IMPOSED BY THE BOARD: 1.THIS OPERATING LICENSE IS SUBJECT OT ALL THE RELEVANT PROVISIONS OF THE GAUTENG PUBLIC PASSENGER ROAD TRANSPORT ACT 7 OF 2001, THE GAUTENG PUBLIC PASSENGER ROAD TRANSPORT REGULATIONS OF 2002, THE NATIONAL LAND TRANSPORT TRANSITION ACT 22 OF 2000, NATIONAL ROAD TRAFFIC ACT 93 OF 1996, REGULATIONS IN TERMS OF THE NATIONAL ROAD TRAFFIC ACT, 1996 AND ALL BY LAWS RELEVANT TO THE LOCAL AUTHORITIES WHERE THE OPERATOR OPERATES. 2. A VALID CERTIFICATE OF FITNESS (COF) MUST BE SUBMITTED TO THE BOARD; SUCH A CERTIFICATE SHALL BE RE-EVALUATED ANNUALLY BY THE BOARD. 3. THE PERMIT HOLDER SHALL HAVE A PUBLIC PASSENGER LIABILITY INSURANCE IN SUCH AMOUNTS AS DETERMINED BY THE BOARD, WHICH SHALL BE AVAILABL IN THE VEHICLE FOR INSPECTION AT ALL TIMES. 4. THE DISTINGUISHING MARK ISSUED WITH THE OPERATING LICENSE MUST BE DISPLAYED ON THE VEHICLE AT ALL TIMES IN THE MANNER PRESCRIBED. 5. THE DRIVER OF THE VEHICLE MUST BE IN POSSESSION OF A VALID PROFESSIONAL DRIVING PERMIT (PRDP). 6. A PRE-DETERMINED TARIFF OF (SEE LIST BELOW) PER ROUTE WHICH IS ADVERTISED SECTION 17 OF THE GPPRTA; GAUTENG PUBLIC PASSENGER ROAD TRANSPORTATION ACT 6. A PRE-DETERMINED TARIFF OF (SEE LIST BELOW) PER ROUTE WHICH IS ADVERTISED AT PRE-DETERMINED TARIFF OF (SEE LIST BELOW) PER ROUTE WHICH IS ADVERT. AT PRETORIA TOLAB AS APPROVED BY THE BOARD WILL BE CHARGED. 7. THE VEHICLE MUST BE MARKED IN THE PRESCRIBED MANNER. 8. THE VEHICLE THA WAS APPROVED FOR THE OPERATIONS MAY NOT BE LATERED WITHOUT BOARD'S APPROVAL. 9. THE AUTHORITY AND CONDITIONS CONTAINED HEREIN MAY BE REVIEWED AT ANY TIME. THESE CONDITIONS MUST BE DISPLAYED WITHIN THE VEHICLE AT ALL TIMES. TARRIFS DESTINATION ECONOMY LUXURY 7 SEATER PRETORIA CENTRAL TO OR TAMBO PRETORIA EAST TO OR TAMBO PRETORIA WEST TO OR TAMBO PRETORIA WEST TO OR TAMBO R450.00 R595.00 R825.00 R530.00 R695.00 R940.00 R450.00 R595.00 R825.00 R695.00 R530.00 R940.00 SANDTON TO OR TAMBO JOHANNESBURG TO OR TAMBO MIDRAND TO OR TAMBO ALBERTON TO OR TAMBO ALBERTON TO OR TAMBO HARTEBEESPOORT TO OR TAMBO HARTEBEESPOORT TO OR TAMBO CENTURION TO OR TAMBO CENTURION TO OR TAMBO LANSERIA TO OR TAMBO KRUGERSDORP TO OR TAMBO RANDBURG TO OR TAMBO JHB NORTH TO OR TAMBO LENASIA SOUTH TO OR TAMBO BOKSBURG TO OR TAMBO BENONI TO OR TAMBO SANDTON TO OR TAMBO R380.00 R510.00 R825.00 R825.00 R380.00 R510.00 R825.00 R825.00 R595.00 R510.00 R380.00 R380.00 R825.00 R510.00 R595.00 R980.00 R595.00 R695.00 R450.00 R825.00 R940.00 R530.00 R530.00 R530.00 R695.00 R940.00 R695.00 R940.00 R595.00 R450.00 R825.00 R530.00 R695.00 R940.00 R595.00 R695.00 R450.00 R825.00 R530.00 R940.00 R380.00 R510.00 R665.00 BENONI TO OR TAMBO R380.00 R510.00 R665.00 TRAILER R450.00 AFTER HOUR FEE STOP OVER FEE PUBLIC HOLIDAY R100.00 (FROM 20H31 TO 05H59) R120.00 R100.00 BABY SEAT OR SEATER WAITING FEE 30 MINUTES CHAUFFER DRIVER R100.00 R100.00 HOURS VEHICLE TYPE RATE ECONOMY SEDA(1-3PAX) LUXURY SEDAN(1-3PAX) R960.00 R1600.00 4 HOURS MPV R1750.00 ECONOMY SEDA (1-3PAX) LUXURY SEDAN (1-3PAX) 8 HOURS R1680.00 R2650.00 R2900.00 MPV SHOULD YOU EXCEED AGREED UPON HOURS, AN ADDITIONAL R250.00 WILL APPLY. OP.8387334. (2) SHIBURI YJ ID NO 3608195241085. (3) DISTRICT: PRETORIA. POSTAL ADDRESS: 810 ZONE 1, GA-RANKUWA, GA-RANKUWA, 0208. (4) NEW APPLICATION. (5) 1 X 13 PASSENGERS. (6) THE CONVEYANCE OF OTHER. (7) AUTHORITY: THE CONVEYANCE OF: EDUCATION AND CHARTER SERVICE: NATIONAL ROUTE CODE: BOARD ROUTE CODE: 8945568 DESTINATION:TO BOIKANYO AND IKAGENG PRIMARY SCHOOL AT PRETORIA UNDER TSHWANE METRO. ORIGIN: FROM GA-RANKUWA. DESCRIPTION: EDUCATION SERVICES IS SPECIFICALLY FOR THE CONVEYANCE OF LEARNERS, STUDENTS, PRE-SCHOOL CHILDREN, AND SUPERVISORS BETWEEN PLACES OF RESIDENCE (THEIR) AND EDUCATION, INSTITUTIONS.

TIME-TABLES: THE SCHEDULES FOR THIS SERVICE IS AS FOLLOWS: DEPARTURE TIMES: 05H30 AM AND 07H00 AM. RETURN TIMES: 13H30 PM AND 16H00 PM. DETAILED ROUTE DESCRIPTION: FROM 810 ZONE 1 GA-RANKUWA AT 05H30 PICK UP FIRST LEARNER DIDINTLE MOHOJANE HOUSE NO.7743 RAMOGDI AT 05H40 SAME STREET PICK UP AOBAKWE HLATJWAO HOUSE NO.441 RAMOGODI AT 05H42 BACK TO SESOKO STREET TURN RIGHT INTO MORE STREET AT T-JUNCTION TURN LEFT INTO NTHATE STREET PROCEED STRAIGHT TURN RIGHT MPOLOKENG STREET TO PICK UP LEHLOGONOLO MAIMANE HOUSE NO.2063 ZONE 1 AT 05H50 MAKE U-TURN PROCEED STRAIGHT INTO KGWERE STREET PASS GA-RANKUWA SHOPPING COMPLEX TURN LEFT INTO KGOKANE STREET PICK UP LESEGO MORAKE AT HOUSE NO.201 ZONE 16 AT 06H05, PROCEED STRAIGHT USING SAME STREET TO PICK UP LETHABO PADI HOUSE NO.274 ZONE 16 AT 06H08 PROCEED AND TURN RIGHT INTO SENNE STREET TO PICK UP GOITSIONE MASHISHI HOUSE NO.496 ZONE 16 AT 06H12, THEN DRIVE TO TSUNAMI TO PICK UP ATLEGANG MOTUKU HOUSE NO.742 EXT 23 AT 06H20 PROCEED STRAIGHT PASS SPAZA SHOP THEN TURN LEFT TO PICK UP OMOLEMO PHOTSWANE HOUSE NO.756 EXT 23 AT 06H22, THEN DRIVE TO EXT 23 PASS AMERICAN SPAZA SHOP TURN RIGHT TO PICK UP KEAMOGETSWE AND KEARABETSWE TSHABALALA HOUSE NO.3 EXT 23 AT 06H26 THEN MAKE U-TURN THEN TURN LEFT PROCEED STRAIGHT AT TRAFFIC CIRCLE TURN RIGHT TO PICK UP GOLOLESEGANG SHIBURI HOUSE NO.1277 EXT 24 AT 06H33, THEN DRIVE TO GA-RANKUWA VIEW TO PICK UP KOKETSO MNISI HOUSE NO.226 PHASE 3 EXT AT 06H50, TURN RIGHT INTO PICK UP KOKETSO MNISI HOUSE NO.226 PHASE 3 EXT AT 06H50, TURN RIGHT AND IMMEDIATE RIGHT INTO NAKEDI STREET TO PICK UP NEO MOCHE HOUSE NO.417 PHASE 2 EXT AT 07H00, THEN DRIVE USING KUWANE STREET TO DEXANYO PRIMARY SCHOOL AND IKAGENG PRIMARY SCHOOL, SAME ROUTE BACK TO LEARNERS' DESTINATION AT 16H00. SERVICES CONDITIONS IMPOSED BY BOARD: 16HO0. SERVICES CONDITIONS IMPOSED BY BOARD: 1. THIS OPERATING LICENCE IS SUBJECT TO ALL THE RELEVANT PROVISIONS OF THE GAUTENG PUBLIC PASSENGER ROAD TRANSPORT ACT 7 OF 2001, THE GAUTENG PUBLIC PASSENGER ROAD TRANSPORT REGULATIONS OF 2002, THE NATIONAL LAND TRANSPORT TRANSITION ACT 22 OF 2000, NATIONAL ROAD TRAFFIC ACT 93 OF 1996, REGULATIONS IN TERMS OF NATIONAL ROAD TRAFFIC ACT, 1996 AND ALL BY-LAWS RELEVANT TO THE LOCAL AUTHORITIES WHERE THE OPERATOR OPERATES. 2. A VALID CERTIFICATE OF FITNESS (COF) MUST BE SUBMITTED TO THE BOARD SUCH A CERTITICATE SHALL BE RE-EVALUATED ANNUALLY. 3. THE PERMIT HOLDER SHALL HAVE PUBLIC PASSENGER LIABILITY INSURANCE IN SUCH AMOUNTS AS DETERMINED BY THE BOARD, WHICH SHALL BE VALID FOR THE DURATION OF THE PERIOD OF THE OPERATING LICENCE AND WHICH SHALL BE AVAILABLE IN THE VEHICLE FOR INSPECTION AT ALL TIMES. 4. THE DISTINGUISHING MARK ISSUED WITH THE OPERATING LICENCE MUST BE DISPLAYED ON THE VEHICLE AT ALL TIMES IN THE MANNER PRESCRIBED. 5. THE DRIVER OF THE VEHICLE MUST BE IN POSESSION OF A VALID PROFESSIONAL DRIVING PERMIT (PRDP). 16H00 5. THE DRIVER OF THE VEHICLE MUST BE IN POSSESSION OF A VALID PROFESSIONAL DRIVING PERMIT (PRDP). 6. THE OPERATOR IS ALSO ALLOWED TO TRANSPORT INDIVIDUALS OR GROUPS OF PASSENGERS (LEARNERS AND EDUCATORS) ON UNSCHEDULED TRIPS TO AND FROM THEIR EDUCATIONAL INSTITUTION, THAT ARE CONCERNED EXCLUSIVELY WITH EDUCATION-RELATED ACTIVITIES. 7. AT ALL TIMES THE HOLDER OF THIS OPERATING LICENCE MUST KEEP IN THE VEHICLE AND COMPLETE A PASSENGER LIST AS PRESCRIBED. (NAME OF PASSENGER, CONTACT PERSON, CONTACT NUMBER AND ADDRESS). 8. THE VEHICLE THAT WAS APPROVED FOR THE OPERATIONS MAY NOT BE ALTERED WITHOUT BOARDÆS APPROVAL 9. THE AUTHORITY AND CONDITIONS CONTAINED HEREIN MAY BE REVIEWED AT ANY TIME. TIME. NOTE: THESE CONDITIONS MUST BE DISPLAYED WITHIN THE VEHICLE NOIE: THESE CONDITIONS MUST BE DISPLAYED WITHIN THE VEHICLE THE CONVEYANCE OF CHARTER TYPE SERVICE: NATIONAL ROUTE CODE: BOARD ROUTE CODE: 8945568 DESTINATION: TO POINTS WITH A COMMON DESTINATION WITHIN THE BOUNDARIES OF THE REPUBLIC OF SOUTH AFRICA AND BACK TO POINTS WITHIN THE PROVINCE OF CAUTERC GAUTENG ORIGIN: FROM POINTS SITUATED WITHIN THE PROVINCE OF GAUTENG DESCRIPTION: TRIPS MUST BE BETWEEN POINTS SITUATED WITHIN THE PROVINCE OF GAUTENG TO POINTS WITH A COMMON DESTINATION WITHIN THE BOUNDARIES OF THE REPUBLIC OF SOUTH AFRICA AND THE SAME GROUP BACK TO THE STARTING POINTS WITHIN THE PROVINCE OF GAUTENG. TIME TABLES: PRE-ARRANGED TRIPS 1. THIS OPERATING LICENCE IS SUBJECT TO ALL THE RELEVANT PROVISIONS OF THE GAUTENG PUBLIC PASSENGER ROAD TRANSPORT ACT 7 OF 2001, THE GAUTENG PUBLIC PASSENGER ROAD TRANSPORT REGULATIONS OF 2002, THE NATIONAL LAND TRANSPORT TRANSITION ACT 22 OF 2000, NATIONAL ROAD TRAFFIC ACT 93 OF 1996, REGULATIONS IN TERMS OF NATIONAL ROAD TRAFFIC ACT, 1996 AND ALL BY-LAWS RELEVANT TO THE LOCAL AUTHORITIES WHERE THE OPERATOR OPERATES. 2. A VALID CERTIFICATE OF FITNESS (COF) MUST BE SUBMITTED TO THE BOARD SUCH A CERTIFICATE SHALL BE RE-EVALUATED ANNUALLY. 3. THE VEHICLE THAT WAS APPROVED FOR THE OPERATIONS MAY NOT BE ALTERED WITHOUT BOARDES APPROVAL. GAUTENG

4. THE PERMIT HOLDER SHALL HAVE PUBLIC PASSENGER LIABILITY INSURANCE IN SUCH AMOUNTS AS DETERMINED BY THE BOARD, WHICH SHALL BE VALID FOR THE AVAILABLE IN THE VEHICLE FOR INSPECTION AT ALL TIMES.
5. THE DISTINGUISHING MARK ISSUED WITH THE OPERATING LICENCE MUST BE DISPLAYED ON THE VEHICLE AT ALL TIMES IN THE MANNER PRESCRIBED.
6. THE DRIVER OF THE VEHICLE MUST BE IN POSSESSION OF A VALID PROFESSIONAL DRIVING PERMIT (PRDP).
7. THIS SERVICE IS FOR THE CONVEYANCE OF GROUPS OF PASSENGERS ON PRE-ARRANGED TRIPS INCLUDING SPECIAL EVENTS WITH A CHAUFFER DRIVEN VEHICLE.
8. A æxSPECIAL EVENTÆX MEANS A CULTURAL, MARRIAGE, FUNERALS, RELIGIOUS, SPORTING (SUPPORTERS OR PARTICIPANTS), RECREATIONAL EVENT, OR ANY ENTERTAINMENT, CONFERENCE, EXHIBITION OR SHOW, WHICH IS TO OCCUR OR BE HELD ON A SPECIFIC DAY OR A NUMBER OF SPECIFIC CONSECUTIVE DAYS AT A PREDETERMINED VENUE OR VENUES;
9. THE VEHICLE MUST BE MARKED IN THE PRESCRIBED MANNER.
10. IN THE CASE OF A LONG DISTANCE SERVICE THE HOLDER MUST KEEP IN THE VEHICLE AND COMPLETE A PASSENGER LIST AS PRESCRIBED. (NAME OF PASSENGER, CONTACT PERSON, CONTACT NUMBER AND ADDRES)
11. THESE CONDITIONS MUST BE DISPLAYED WITHIN THE VEHICLE OP.8387380. (2) MOGASHOA MK ID NO 5704025858087. (3) DISTRICT: PRETORIA. POSTAL ADDRESS: BLOCK B ROOM 14, MAMELODI WEST, 0122. (4) APPLICATION. (5) 1 X 15 PASSENGERS. (6) THE CONVEYANCE OF OTHER. (7) NEW AUTHORITY: THE CONVEYANCE OF: CHARTER TYPE SERVICE: NATIONAL ROUTE CODE: NATIONAL ROUTE CODE: BOARD ROUTE CODE: 8945577 DESTINATION: TO POINTS WITH A COMMON DESTINATION WITHIN THE BOUNDARIES OF THE REPUBLIC OF SOUTH AFRICA AND BACK TO POINTS WITHIN THE PROVINCE OF GAUTENG ORIGIN: FROM POINTS SITUATED WITHIN THE PROVINCE OF GAUTENG DESCRIPTION: TRIPS MUST BE BETWEEN POINTS SITUATED WITHIN THE PROVINCE OF GAUTENG TO POINTS WITH A COMMON DESTINATION WITHIN THE BOUNDARIES OF THE REPUBLIC OF SOUTH AFRICA AND THE SAME GROUP BACK TO THE STARTING POINTS WITHIN THE PROVINCE OF GAUTENG TIME-TABLES: PRE-ARRANGED TRIPS SERVICE CONDITIONS IMPOSED BY THE BOARD: 1. THIS OPERATING LICENCE IS SUBJECT TO ALL THE RELEVANT PROVISIONS OF THE GAUTENG PUBLIC PASSENGER ROAD TRANSPORT ACT 7 OF 2001, THE GAUTENG PUBLIC PASSENGER ROAD TRANSPORT REGULATIONS OF 2002, THE NATIONAL LAND TRANSPORT TRANSITION ACT 22 OF 2000, NATIONAL ROAD TRAFFIC ACT 93 OF 1996, REGULATIONS IN TERMS OF NATIONAL ROAD TRAFFIC ACT, 1996 AND ALL BY-LAWS RELEVANT TO THE LOCAL AUTHORITIES WHERE THE OPERATOR OPERATES. 2. A VALID CERTIFICATE OF FITNESS (COF) MUST BE SUBMITTED TO THE BOARD ON AN ANNUAL BASIS ONE YEAR FROM THE DATE OF ISSUE. 3. THE VEHICLE THAT WAS APPROVED FOR THE OPERATIONS MAY NOT BE ALTERED WITHOUT BOARD'S APPROVAL 4. THE PERMIT HOLDER SHALL HAVE PUBLIC PASSENGER LIABILITY INSURANCE IN ORIGIN: FROM POINTS SITUATED WITHIN THE PROVINCE OF GAUTENG 3. THE VEHICLE THAT WAS AFFROVED FOR THE OPERATIONS MAY NOT BE ALTERED WITHOUT BOARD'S APPROVAL 4. THE PERMIT HOLDER SHALL HAVE PUBLIC PASSENGER LIABILITY INSURANCE IN SUCH AMOUNTS AS DETERMINED BY THE BOARD, WHICH SHALL BE VALID FOR THE DURATION OF THE PERIOD OF THE OPERATING LICENCE AND WHICH SHALL BE AVAILABLE IN THE VEHICLE FOR INSPECTION AT ALL TIMES. 5.THE DISTINGUISING MARK ISSUED WITH THE OPERATING LICENSE MUST BE DISPLAYED ON THE VEHICLE AT ALL TIMES IN THE MANNER PRESCRIBED. 6. THE DRIVER OF THE VEHICLE MUST BE IN POSSESSION OF A VALID PROFESSIONAL DRIVING PERMIT (PRDP). 7. THIS SERVICE IS FOR THE CONVEYANCE OF GROUPS OF PASSENGERS ON PRE-ARRANGED TRIPS INCLUDING SPECIAL EVENTS WITH A CHAUFFER DRIVEN VEHICLE. 8. A SPECIAL EVENT MEANS A CULTURAL, MARRIAGE, FUNERALS, RELIGIOUS, SPORTING (SUPPORTERS OR PARTICIPANTS), RECREATIONAL EVENT, OR ANY ENTERTAINMENT, CONFERENCE, EXHIBITION OR SHOW, WHICH IS TO OCCURE OR TO BE HELD ON A SPECIFIC DAY OR A NUMBER OF SPECIFIC CONSECUTIVE DAYS AT A PREDETERMINED VENUE OR VENUES; 9. IN THE CASE OF A LONG DISTANCE SERVICE THE HOLDER MUST KEEP IN THE VEHICLE AND COMPLETE A PASSENGER LIST AS PRESCRIBED. (NAME OF PASSENGER, CONTACT PERSON, CONTACT NUMBER AND ADDRESS) 10. THE AUTHORITY AND CONDITIONS CONTAINED HEREIN MAY BE REVIEWED AT ANY TIME. TIME. NOTE: THESE CONDITIONS MUST BE DISPLAYED WITHIN THE VEHICLE. OP.8387400. (2) W MATLALA TRANSPORT SERVICES CC ID NO 201010315623. (3) DISTRICT: PRETORIA. POSTAL ADDRESS: 124 SECTION A, PALM SPRINGS, VEREENIGING, 1939. (4) NEW APPLICATION. (5) 1 X 16 PASSENGERS. (6) THE CONVEYANCE OF OTHER. (7) AUTHORITY: THE CONVEYANCE OF: CHARTER TYPE SERVICE: NATIONAL ROUTE CODE: BOARD ROUTE CODE: 8945614 DESTINATION: TO POINTS WITH A COMMON DESTINATION WITHIN THE BOUNDARIES OF

No. 35418 **21**

THE REPUBLIC OF SOUTH AFRICA AND BACK TO POINTS WITHIN THE PROVINCE OF GAUTENG ORIGIN: FROM POINTS SITUATED WITHIN THE PROVINCE OF GAUTENG DESCRIPTION: TRIPS MUST BE BETWEEN POINTS SITUATED WITHIN THE PROVINCE OF GAUTENG TO POINTS WITH A COMMON DESTINATION WITHIN THE BOUNDARIES OF THE REPUBLIC OF SOUTH AFRICA AND THE SAME GROUP BACK TO THE STARTING POINTS WITHIN THE PROVINCE OF GAUTENG TIME-TABLES: PRE-ARRANGED TRIPS SERVICE CONDITIONS IMPOSED BY THE BOARD: 1. THIS OPERATING LICENCE IS SUBJECT TO ALL THE RELEVANT PROVISIONS OF THE GAUTENG PUBLIC PASSENGER ROAD TRANSPORT ACT 7 OF 2001, THE GAUTENG PUBLIC PASSENGER ROAD TRANSPORT REGULATIONS OF 2002, THE NATIONAL LAND TRANSPORT TRANSITION ACT 22 OF 2000, NATIONAL ROAD TRAFFIC ACT 93 OF 1996, REGULATIONS IN TERMS OF NATIONAL ROAD TRAFFIC ACT, 1996 AND ALL BY-LAWS RELEVANT TO THE LOCAL AUTHORITIES WHERE THE OPERATOR OPERATES. 2. A VALID CERTIFICATE OF FITNESS (COF) MUST BE SUBMITTED TO THE BOARD ON AN ANNUAL BASIS ONE YEAR FROM THE DATE OF ISSUE. 3. THE VEHICLE THAT WAS APPROVED FOR THE OPERATIONS MAY NOT BE ALTERED WITHOUT BOARD'S APPROVAL ORIGIN: FROM POINTS SITUATED WITHIN THE PROVINCE OF GAUTENG WITHOUT BOARD'S APPROVAL WITHOUT BOARD'S APPROVAL 4. THE PERMIT HOLDER SHALL HAVE PUBLIC PASSENGER LIABILITY INSURANCE IN SUCH AMOUNTS AS DETERMINED BY THE BOARD, WHICH SHALL BE VALID FOR THE DURATION OF THE PERIOD OF THE OPERATING LICENCE AND WHICH SHALL BE AVAILABLE IN THE VEHICLE FOR INSPECTION AT ALL TIMES. 5. THE DISTINGUISING MARK ISSUED WITH THE OPERATING LICENSE MUST BE DISPLAYED ON THE VEHICLE AT ALL TIMES IN THE MANNER PRESCRIBED. 6. THE DRIVER OF THE VEHICLE MUST BE IN POSSESSION OF A VALID PROFESSIONAL DRIVING PERMIT (PRDP). 7. THIS SERVICE IS FOR THE CONVEYANCE OF GROUPS OF PASSENGERS ON DEPENDENT OF THE VEHICLE ADDITION OF THE OPERATION OF PASSENGERS ON DRIVING PERMIT (PRDP). 7. THIS SERVICE IS FOR THE CONVEYANCE OF GROUPS OF PASSENGERS ON PRE-ARRANGED TRIPS INCLUDING SPECIAL EVENTS WITH A CHAUFFER DRIVEN VEHICLE. 8. A SPECIAL EVENT MEANS A CULTURAL, MARRIAGE, FUNERALS, RELIGIOUS, SPORTING (SUPPORTERS OR PARTICIPANTS), RECREATIONAL EVENT, OR ANY ENTERTAINMENT, CONFERENCE, EXHIBITION OR SHOW, WHICH IS TO OCCURE OR TO BE HELD ON A SPECIFIC DAY OR A NUMBER OF SPECIFIC CONSECUTIVE DAYS AT A PREDETERMINED VENUE OR VENUES; 9. IN THE CASE OF A LONG DISTANCE SERVICE THE HOLDER MUST KEEP IN THE VEHICLE AND COMPLETE A PASSENGER LIST AS PRESCRIBED. (NAME OF PASSENGER, CONTACT PERSON, CONTACT NUMBER AND ADDRESS) 10.THE AUTHORITY AND CONDITIONS CONTAINED HEREIN MAY BE REVIEWED AT ANY TIME. TIME. NOTE: THESE CONDITIONS MUST BE DISPLAYED WITHIN THE VEHICLE. OP.8387401. (2) PHELA NA ID NO 8707255967087. (3) DISTRICT: PRETORIA. POSTAL ADDRESS: 23 CUMING STREET, LOTUS GARDENS, PRETORIA, 0126. (4) NEW APPLICATION. (5) 2 X 22 PASSENGERS. (6) THE CONVEYANCE OF OTHER. (7) AUTHORITY: THE CONVEYANCE OF: CHARTER TYPE SERVICE: NATIONAL ROUTE CODE: BOARD ROUTE CODE: 8945613 DESTINATION: TO POINTS WITH A COMMON DESTINATION WITHIN THE BOUNDARIES OF THE REPUBLIC OF SOUTH AFRICA AND BACK TO POINTS WITHIN THE PROVINCE OF GAUTENG ORIGIN: FROM POINTS SITUATED WITHIN THE PROVINCE OF GAUTENG DESCRIPTION: TRIPS MUST BE BETWEEN POINTS SITUATED WITHIN THE PROVINCE OF GAUTENG TO POINTS WITH A COMMON DESTINATION WITHIN THE BOUNDARIES OF THE REPUBLIC OF SOUTH AFRICA AND THE SAME GROUP BACK TO THE STARTING POINTS WITHIN THE PROVINCE OF GAUTENG TIME-TABLES: PRE-ARRANGED TRIPS TIME-TABLES: PRE-ARRANGED TRIPS SERVICE CONDITIONS IMPOSED BY THE BOARD: 1. THIS OPERATING LICENCE IS SUBJECT TO ALL THE RELEVANT PROVISIONS OF THE GAUTENG PUBLIC PASSENGER ROAD TRANSPORT ACT 7 OF 2001, THE GAUTENG PUBLIC PASSENGER ROAD TRANSPORT REGULATIONS OF 2002, THE NATIONAL LAND TRANSPORT TRANSITION ACT 22 OF 2000, NATIONAL ROAD TRAFFIC ACT 93 OF 1996, REGULATIONS IN TERMS OF NATIONAL ROAD TRAFFIC ACT, 1996 AND ALL BY-LAWS RELEVANT TO THE LOCAL AUTHORITIES WHERE THE OPERATOR OPERATES. 2. A VALID CERTIFICATE OF FITNESS (COF) MUST BE SUBMITTED TO THE BOARD ON AN ANNUAL BASIS ONE YEAR FROM THE DATE OF ISSUE. 3. THE VEHICLE THAT WAS APPROVED FOR THE OPERATIONS MAY NOT BE ALTERED WITHOUT BOARD'S APPROVAL 4. THE PERMIT HOLDER SHALL HAVE PUBLIC PASSENGER LIABILITY INSURANCE IN WITHOUT BOARD'S APPROVAL 4. THE PERMIT HOLDER SHALL HAVE PUBLIC PASSENGER LIABILITY INSURANCE IN SUCH AMOUNTS AS DETERMINED BY THE BOARD, WHICH SHALL BE VALID FOR THE DURATION OF THE PERIOD OF THE OPERATING LICENCE AND WHICH SHALL BE AVAILABLE IN THE VEHICLE FOR INSPECTION AT ALL TIMES. 5. THE DISTINGUISING MARK ISSUED WITH THE OPERATING LICENSE MUST BE DISPLAYED ON THE VEHICLE AT ALL TIMES IN THE MANNER PRESCRIBED. 6. THE DRIVER OF THE VEHICLE MUST BE IN POSSESSION OF A VALID PROFESSIONAL DEDIVING DEDMIT (DEDD) 0. THE DRIVER OF THE VEHICLE MUST BE IN POSSESSION OF A VALL PROFESSIONAL DRIVING PERMIT (PRDP). 7. THIS SERVICE IS FOR THE CONVEYANCE OF GROUPS OF PASSENGERS ON PRE-ARRANGED TRIPS INCLUDING SPECIAL EVENTS WITH A CHAUFFER DRIVEN VEHICLE.

8. A SPECIAL EVENT MEANS A CULTURAL, MARRIAGE, FUNERALS, RELIGIOUS, SPORTING (SUPPORTERS OR PARTICIPANTS), RECREATIONAL EVENT, OR ANY ENTERTAINMENT, CONFERENCE, EXHIBITION OR SHOW, WHICH IS TO OCCURE OR TO BE HELD ON A SPECIFIC DAY OR A NUMBER OF SPECIFIC CONSECUTIVE DAYS AT A PREDETERMINED VENUE OR VENUES; 9. IN THE CASE OF A LONG DISTANCE SERVICE THE HOLDER MUST KEEP IN THE VEHICLE AND COMPLETE A PASSENGER LIST AS PRESCRIBED. (NAME OF PASSENGER, CONTACT PERSON, CONTACT NUMBER AND ADDRESS) 10.THE AUTHORITY AND CONDITIONS CONTAINED HEREIN MAY BE REVIEWED AT ANY TTME. TIME. NOTE: THESE CONDITIONS MUST BE DISPLAYED WITHIN THE VEHICLE. OP.8387402. (2) MABUNDA RS ID NO 6604215277081. (3) DISTRICT: PRETORIA. POSTAL ADDRESS: 1782 HSI-SHE STREET, CULTURAL PARK, BRONKHORSTSPRUIT, 1020. (4) NEW APPLICATION. (5) 1 X 10 PASSENGERS. (6) THE CONVEYANCE OF OTHER. (7) AUTHORITY: OTHER. (7) AUTHORITY: THE CONVEYANCE OF: EDUCATION AND CHARTER SERVICE: NATIONAL ROUTE CODE: BOARD ROUTE CODE: 8945612 DESTINATION: TO ALTHEA INDEPENDENT SCHOOL AT PRETORIA UNDER TSHWANE METROPOLITAN AREA. ORIGIN: FROM BRONKHORSTSPRUIT DETAILOUTION ARCHART ORIGIN: FROM BRONKHORSTSPRUIT. DESCRIPTION: EDUCATION SERVICES IS SPECIFICALLY FOR THE CONVEYANCE OF LEARNERS, STUDENTS, PRE-SCHOOL CHILDREN, AND SUPERVISORS BETWEEN PLACES OF RESIDENCE (THEIR) AND EDUCATION, INSTITUTIONS. TIME-TABLES: THE SCHEDULES FOR THIS SERVICE IS AS FOLLOWS: DEPARTURE TIMES: 06H00 AM AND 07H00 AM. RETURN TIMES: 13H30 PM AND 15H30 PM. DETAILED ROUTE DESCRIPTION: FROM HOUSE NO.1782 HSI-SHE STREET CALTURA PARK AT 06H00 TURN RIGHT INTO HOUSE NO.1805 TSU-PEI STREET, PICK UP ONE LEARNER AT 06H10 THEN PROCEED STRAIGHT AND TURN LEFT TO HOUSE NO.1226 KAN-FU STREET, PICK UP THREE LEARNERS AT 06H25, AT CHING-LIANG STREET TURN RIGHT TO HOUSE NO.1168, PICK UP TWO CHILDREN AT 06H33, PROCEED STRAIGHT AT HOUSE NO.1251 PICK UP ONE LEARNER AT 06H38, TURN RIGHT AT THE CORNER HOUSE NO.1719 DON STREET PICK UP THREE LEARNERS AT 06H45 THEN GO TO CATHIES STREET PASS ERASMUS SCHOOL AND DOWN AT THE ROBOT TURN RIGHT AT CHURCH STREET INTO ALTJEA INDEPENDENT SCHOOL AND DROP OFF AT 07H00, SAME ROUTE BACK TO LEARNERS' DESTINATION AT 13H30 UNTIL 15H30. SCHOOL AND DROP OFF AT 07HOU, SAME ROUTE BACK TO LEARNERS DESTINATION AT 13H30 UNTIL 15H30. SERVICES CONDITIONS IMPOSED BY BOARD: 1. THIS OPERATING LICENCE IS SUBJECT TO ALL THE RELEVANT PROVISIONS OF THE GAUTENG PUBLIC PASSENGER ROAD TRANSPORT ACT 7 OF 2001, THE GAUTENG PUBLIC PASSENGER ROAD TRANSPORT REGULATIONS OF 2002, THE NATIONAL LAND TRANSPORT TRANSITION ACT 22 OF 2000,NATIONAL ROAD TRAFFIC ACT 93 OF 1996, REGULATIONS IN TERMS OF NATIONAL ROAD TRAFFIC ACT, 1996 AND ALL BY-LAWS RELEVANT TO THE LOCAL AUTHORITIES WHERE THE OPERATOR OPERATES. 2. A VALID CERTIFICATE OF FITNESS (COF) MUST BE SUBMITTED TO THE BOARD SUCH A CERTITICATE SHALL BE RE-EVALUATED ANNUALLY. 3. THE PERMIT HOLDER SHALL HAVE PUBLIC PASSENGER LIABILITY INSURANCE IN SUCH AMOUNTS AS DETERMINED BY THE BOARD, WHICH SHALL BE VALID FOR THE DURATION OF THE PERIOD OF THE OPERATING LICENCE AND WHICH SHALL BE AVAILABLE IN THE VEHICLE FOR INSPECTION AT ALL TIMES. 4. THE DISTINGUISHING MARK ISSUED WITH THE OPERATING LICENCE MUST BE DISPLAYED ON THE VEHICLE AT ALL TIMES IN THE MANNER PRESCRIBED. 5. THE DRIVER OF THE VEHICLE MUST BE IN POSSESSION OF A VALID PROFESSIONAL DRIVING PERMIT (PRDP). 6. THE OPERATOR IS ALSO ALLOWED TO TRANSPORT INDIVIDUALS OR GROUPS OF PASSENGERS (LEARNERS AND EDUCATORS) ON UNSCHEDULED TRIPS TO AND FROM THEIR EDUCATIONAL INSTITUTION, THAT ARE CONCERNED EXCLUSIVELY WITH EDUCATIONAL INSTITUTION, THAT ARE CONCERNED EXCLUSIVELY WITH 13H30 UNTIL 15H30. EDUCATION-RELATED ACTIVITIES. 7. AT ALL TIMES THE HOLDER OF THIS OPERATING LICENCE MUST KEEP IN THE V. AT ALL TIMES THE HOLDER OF THIS OPERATING LICENCE MUST KEEP IN THE VEHICLE AND COMPLETE A PASSENGER LIST AS PRESCRIBED. (NAME OF PASSENGER, CONTACT PERSON, CONTACT NUMBER AND ADDRESS). 8. THE VEHICLE THAT WAS APPROVED FOR THE OPERATIONS MAY NOT BE ALTERED WITHOUT BOARDÆS APPROVAL 9. THE AUTHORITY AND CONDITIONS CONTAINED HEREIN MAY BE REVIEWED AT ANY TIME TIME. NOTE: THESE CONDITIONS MUST BE DISPLAYED WITHIN THE VEHICLE THE CONVEYANCE OF CHARTER TYPE SERVICE: NATIONAL ROUTE CODE: NATIONAL ROUTE CODE: BOARD ROUTE CODE: 8945612 DESTINATION: TO POINTS WITH A COMMON DESTINATION WITHIN THE BOUNDARIES OF THE REPUBLIC OF SOUTH AFRICA AND BACK TO POINTS WITHIN THE PROVINCE OF GAUTENG ORIGIN: FROM POINTS SITUATED WITHIN THE PROVINCE OF GAUTENG DESCRIPTION: TRIPS MUST BE BETWEEN POINTS SITUATED WITHIN THE PROVINCE OF GAUTENG TO POINTS WITH A COMMON DESTINATION WITHIN THE BOUNDARIES OF THE REPUBLIC OF SOUTH AFRICA AND THE SAME GROUP BACK TO THE STARTING POINTS

No. 35418 23

WITHIN THE PROVINCE OF GAUTENG. TIME TABLES: PRE-ARRANGED TRIPS 1. THIS OPERATING LICENCE IS SUBJECT TO ALL THE RELEVANT PROVISIONS OF THE GAUTENG PUBLIC PASSENGER ROAD TRANSPORT ACT 7 OF 2001, THE GAUTENG PUBLIC PASSENGER ROAD TRANSPORT REGULATIONS OF 2002, THE NATIONAL LAND TRANSPORT TRANSITION ACT 22 OF 2000, NATIONAL ROAD TRAFFIC ACT 93 OF 1996, REGULATIONS IN TERMS OF NATIONAL ROAD TRAFFIC ACT, 1996 AND ALL BY-LAWS RELEVANT TO THE LOCAL AUTHORITIES WHERE THE OPERATOR OPERATES. 2. A VALID CERTIFICATE OF FITNESS (COF) MUST BE SUBMITTED TO THE BOARD SUCH A CERTIFICATE SHALL BE RE-EVALUATED ANNUALLY. 3. THE VEHICLE THAT WAS APPROVED FOR THE OPERATIONS MAY NOT BE ALTERED WITHOUT BOARDÆS APPROVAL. 4. THE PERMIT HOLDER SHALL HAVE PUBLIC PASSENGER LIABILITY INSURANCE IN WITHIN THE PROVINCE OF GAUTENG 4. THE PERMIT HOLDER SHALL HAVE PUBLIC PASSENGER LIABILITY INSURANCE IN SUCH AMOUNTS AS DETERMINED BY THE BOARD, WHICH SHALL BE VALID FOR THE AVAILABLE IN THE VEHICLE FOR INSPECTION AT ALL TIMES. 5. THE DISTINGUISHING MARK ISSUED WITH THE OPERATING LICENCE MUST BE DISPLAYED ON THE VEHICLE AT ALL TIMES IN THE MANNER PRESCRIBED. 6. THE DRIVER OF THE VEHICLE MUST BE IN POSSESSION OF A VALID PROFESSIONAL DRIVING PERMIT (PRDP). 7. THIS SERVICE IS FOR THE CONVEYANCE OF GROUPS OF PASSENGERS ON 7. THIS SERVICE IS FOR THE CONVEYANCE OF GROUPS OF PASSENGERS ON PRE-ARRANGED TRIPS INCLUDING SPECIAL EVENTS WITH A CHAUFFER DRIVEN VEHICLE.
8. A ææSPECIAL EVENTÆÆ MEANS A CULTURAL, MARRIAGE, FUNERALS, RELIGIOUS, SPORTING (SUPPORTERS OR PARTICIPANTS), RECREATIONAL EVENT, OR ANY ENTERTAINMENT, CONFERENCE, EXHIBITION OR SHOW, WHICH IS TO OCCUR OR BE HELD ON A SPECIFIC DAY OR A NUMBER OF SPECIFIC CONSECUTIVE DAYS AT A PREDETERMINED VENUE OR VENUES;
9. THE VEHICLE MUST BE MARKED IN THE PRESCRIBED MANNER.
10. IN THE CASE OF A LONG DISTANCE SERVICE THE HOLDER MUST KEEP IN THE VEHICLE AND COMPLETE A PASSENGER LIST AS PRESCRIBED. (NAME OF PASSENGER, CONTACT PERSON, CONTACT NUMBER AND ADDRESS)
THE AUTHORITY AND CONDITIONS CONTAINED HEREIN MAY BE REVIEWED AT ANY TIME. NOTE: THESE CONDITIONS MUST BE DISPLAYED WITHIN THE VEHICLE OP.8387403. (2) MABUNDA RS ID NO 6604215277081. (3) DISTRICT: PRETO POSTAL ADDRESS: 1782 HSI-SHE STREET, CULTURAL PARK, BRONKHORSTSPRUIT, 1020. (4) NEW APPLICATION. (5) 1 X 14 PASSENGERS. (6) THE CONVEYANCE OF OTHER. (7) AUTHORITY: (3) DISTRICT: PRETORIA. POSTAL ADDRESS: 1782 HSI-SHE STREET, CULTURAL PARK, BRONKHORSTSPRUIT, 1020. (4) NEW APPLICATION. (5) 1 X 14 PASSENGERS. (6) THE CONVEYANCE OF OTHER. (7) AUTHORITY:
 THE CONVEYANCE OF: STAFF TRANSPORT SERVICE AND CHARTER-TYPE SERVICE: NATIONAL ROUTE CODE: N/A BOARD ROUTE CODE: 8945611
 DESTIMATION: KUSILE FOWER STATION.
 ORIGIN: EMPLOYEES WILL BE TRANSPORTED BETWEEN CALTURA PARK, MASADA FIRST STREET AND TUSCAN VILLAGE IN TSWANE METROPOLITAN AREA.
 DESCRIPTION: STAFF SERVICE MEANS A PUBLIC TRANSPORT OR A VEHICLE PROVIDED BY MEANS OF A VEHICLE OWNED BY AN EMPLOYER OR A VEHICLE PROVIDED BY ADD STORT OPERATOR IN TERMS OF A CONTRACT WITH THE EMPLOYER, WHEN USDE EXCLUSIVELY FOR THE CONVEYANCE OF THE EMPLOYER'S EMPLOYER;
 TIME-TABLES: DEPARTURE TIMES: (SHIFT 01 - 05:30AM - RETURN TIMES: 16:30PM THE SCHEDULES FOR THIS SERVICE ARE AS POLLOWS: DETAILED ROUTE DESCRIPTION:
 FROM HOUSE NO.1782 HSI-SHE STREET CALTURA PARK HOUSE NO.11 AUTHISS: 16:30PM THE SCHEDULES FOR THIS SERVICE ARE AS POLLOWS: DETAILED TO HOUSE NO.14
 KULAN-YIN STREET, PICK UP ONE STAFF AND TURN RIGHT JOIN CATHIES STREET AT THE ROBOT TURN LEFT GO STRAIGHT TO RIAMA PARK HOUSE NO.11 LIBIISCUS STREET AT THE ROBOT TURN LEFT HOOSE NO.21 BEND UT OIT STREET PICK UP TWO PEOPLE AT 06H00
 HOUSE NO.14, 60 BACK TO MAEN ROAD CHURCH STREET AND TURN RIGHT TO MASADA FICK UP TWO PEOPLE AT 06H20.
 HEN TURN RIGHT TO HOUSE NO.21 BEND UT OIT STREET PICK UP TWO PEORLE AT 06H25.
 THEN TURN RIGHT TO HOUSE NO.12 DESTINATION, DROF OFF AT WORK AT 07H00.
 SAME ROUTE BACK TO STAFFS' DESTINATION AT 16H30.
 SERVICE ONDTIONS IMPOSED BY THANSPORT ACT 7 OF 2001. THE GAUTENG PUBLIC PASSENGER ROAD TRANSPORT ACT 7 OF 2001. THE GAUTENG PUBLIC PASSENGER ROAD TRANSPORT ACT 7 OF 2001. THE GAUTENG PUBLIC PASSENGER ROAD TRANSPORT ACT 7 OF 2001. THE GAUTENG PUBLIC PASSENGER ROAD TRANSPORT RET 7 OF 2001. THE GAULATIONS IN TARMSPORT TO THE DORATOR

WITHOUT BOARD'S APPROVAL 7.THEAUTHOUT BOARD'S APPROVAL 7.THEAUTHORITY AND CONDITIONS CONTAINED HEREIN MAY BE REVIEWED AT ANY TIME. THE CONVEYANCE OF: CHARTER TYPE SERVICE: NATIONAL ROUTE CODE: N/A BOARD ROUTE CODE: 8945611 DESTINATION: TO POINTS WITH A COMMON DESTINATION WITHIN THE BOUNDARIES OF THE REPUBLIC OF SOUTH AFRICA AND BACK TO POINTS WITHIN THE PROVINCE OF GAUTENG ORIGIN: FROM POINTS SITUATED WITHIN THE PROVINCE OF GAUTENG DESCRIPTION: TRIPS MUST BE BETWEEN POINTS SITUATED WITHIN THE PROVINCE OF GAUTENG TO POINTS WITH A COMMON DESTINATION WITHIN THE BOUNDARIES OF THE REPUBLIC OF SOUTH AFRICA AND THE SAME GROUP BACK TO THE STARTING POINTS WITHIN THE PROVINCE OF GAUTENG TIME-TABLES: PRE-ARRANGED TRIPS TIME-TABLES: PRE-ARRANGED TRIPS SERVICE CONDITION IMPOSED BY THE BOARD: 1. THIS OPERATING LICENSE IS SUBJECT TO ALL THE RELEVANT PROVISIONS OF THE GAUTENG PUBLIC PASSENGER ROAD TRANSPORT ACT 7 OF 2001, THE GAUTENG PUBLIC PASSENGER ROAD TRANSPORT REGULATIONS OF 2002, THE NATIONAL LAND TRANSPORT TRANSITION ACT 22 OF 2000, NATIONAL ROAD TRAFFIC ACT 93 OF 1996, REGULATIONS IN TERMS OF NATIONAL ROAD TRAFFIC ACT, 1996 AND ALL BY-LAWS RELEVANT TO THE LOCAL AUTHORITIES WHERE THE OPERATOR OPERATES. 2. A VALID CERTIFICATE OF FITNESS (COF) MUST BE SUBMITTED TO THE BOARD SUCH A CERTIFICATE SHALL BE RE-EVALUATED ANNUALLY. 3. THE VEHICLE THAT WAS APPROVED FOR THE OPERATIONS MAY NOT BE ALTERED WITHOUT BOARD'S APPROVAL 4. THE PERMIT HOLDER SHALL HAVE A PUBLIC PASSENGER LIABULTY INSURANCE IN WITHOUT BOARD'S APPROVAL 4. THE PERMIT HOLDER SHALL HAVE A PUBLIC PASSENGER LIABILITY INSURANCE IN SUCH AMOUNT AS DETERMINED BY THE BOARD, WHICH SHALL BE VALID FOR THE DURATION OF THE PERIOD OF THE OPERATING LICENSE AND WHICH SHALL BE AVAILABLE IN THE VEHICLE FOR INSPECTION AT ALL TIMES. 5. THE DISTINGUISHIN MARK ISSUED WITH THE OPERATING LICENSE MUST BE DISPLAYED ON THE VEHICLE AT ALL TIMES IN THE MANNER PRESCRIBED. 6. THE DRIVER OF THE VEHICLE MUST BE IN POSSESSION OF A VALID PROFFESSIONAL 6. THE DRIVER OF THE VEHICLE MUST BE IN POSSESSION OF A VALID PROFFESSIONAL DRIVING PERMIT (PRDP). 10.THESERVICE IS FOR THE CONVEYANCE OF GROUPS OF PASSENGERS ON PRE-ARRANGED TRIPS INCLUDING SPECIAL EVENTS WITH A CHAUFFER DRIVEN VEHICLE. 8. A "SPECIAL EVENTS" MEANS A CULTURAL, MARRIAGE, FUNERALS, RELIGIOUS, SPORTING (SUPPORTERS OR PARTICIPANTS), RECREATIONAL EVENT, OR ANY ENTERTAINMENT, CONFERENCE, EXHIBITION OR SHOW, WHICH IS TO OCCUR OR BE HELD ON A SPECIFIC DAY OR A NUMBER OF SPECIFIC CONSECUTIVE DAYS AT A PREDETERMINED VENUE OR VENUES; 9. THE VEHICLE MUST BE MARKED IN THE PRESCRIBED MANNER. 10. IN THE CASE OF A LONG DISTANCE SERVICE THE HOLDER MUST KEEP IN THE VEHICLE AND COMPLETE A PASSENGER LIST AS PRESCRIBED. (NAME OF PASSENGER, CONTACT PERSON, CONTACT NUMBER AND ADDRESS) THE AUTHORITY AND CONDITIONS CONTAINED HEREIN MAY BE REVIEWED AT ANY TIME. NOTE: THESE CONDITIONS MUST BE DISPLAYED WITHIN THE VEHICLE OP.8387452. (2) MORNING STAR TRAVELERS CC ID NO 200725259523. (3) DISTRICT: PRETORIA. POSTAL ADDRESS: 548 BLOCK AA, SOSHANGUVE, SOSHANGUV 0152. (4) ADDITIONAL VEHICLE. (5) 1 X 4 PASSENGERS. (6) THE CONVEYANCE OF OTHER. (7) AUTHORITY: THE CONVEYANCE OF: SHUTTLE SERVICE: NATIONAL ROUTE CODE: 20172020 SOSHANGUVE, BOARD ROUTE CODE: 8917889 DESTINATION: O.R. TAMBO INTERNATIONAL/JOHANNESBURG METROPOLITAN AREA. ORIGIN: GREATER TSHWANE (PRETORIA) AREA. DESCRIPTION: SHUTTLE SERVICE MEANS A PUBLIC PASSENGER ROAD TRANSPORT SERVICE PROVIDED IN: SERVICE PROVIDED IN: THE FOLLOWING LIMITED AREA: JOHANNESBURG METROPOLITAN AREA AND GREATER TSHWANE (PRETORIA) AREA. THIS IS AN UNSCHEDULED SERVICE ON DEMAND, REFERRED TO IN SECTION 17 OF THE PUBLIC PASSENGER ROAD TRANSPORT ACT 7 OF 2001, THE GAUTENG PUBLIC TRANSPORT REGULATIONS OF 2002, THE NATIONAL LAND TRANSPORT TRANSITION ACT 22 OF 2000, NATIONAL ROAD TRAFFIC ACT OF 1996 AND ALL BY/LAWS RELEVANT TO THE LOCAL AUTHORITIES WHERE THE OPERATOR OPERATES. 2. A VALID CERTIFICATE OF FITNESS (COF) MUST BE SUBMITTED TO THE BOARD SUCH A CERTIFICATE SHALL BE RE-EVALUATED ANNUALLY. 3. THE PERMIT HOLDER SHALL HAVE PUBLIC PASSENGER LIABILITY INSURANCE IN SUCH AMOUNTS AS DETERMINED BY THE BOARD, WHICH SHALL BE VALID FOR THE DURATION OF THE PERIOD OF THE OPERATING LICENCE AND WHICH SHALL BE AVAILABLE IN THE VEHICLE FOR INSPECTION AT ALL TIMES. 4. THE DISTINGUISHING MARK ISSUED WITH THE OPERATING LICENSE MUST BE DISPLAYED ON THE VEHICLE AT ALL TIMES IN THE MANNER PRESCRIBED. 5. THE DRIVER OF THE VEHICLE MUST BE IN POSSESSION OF A VALID PROFESSIONAL DRIVING PERMIT (PRDP). 6.A PREDETERMINED TARIFF OF (SEE LIST BELOW)PER ROUTE WHICH IS ADVERTISED SERVICE PROVIDED IN: 6.A PREDETERMINED TARIFF OF (SEE LIST BELOW)PER ROUTE WHICH IS ADVERTISED
AT TSHWANE TOLAB AS APPROVED BY THE BOARD WILL BE CHARGED.
7. THE VEHICLE MUST VE MARKED IN THE PRESCRIBED MANNER.
8. THE AUTHORITY AND CONDITIONS CONTAINED HEREIN MAY BE REVIEWED AT ANYTIME

No. 35418 25

SHUTTLE TARRIFFS AS APPROVED BY THE BOARD : BOSMAN, MAGNOLIA DEL PTA CBD RE PTA CBD R60,00 R80,00 R100,00 R100.00 R80,00 R100,00 R120,00 PTA CBD GEZINA R100,00 R100,00 R120,00 WAVERLY EASTLYNNE PTA CBD EERSTERUS PTA CBD R160,00 R170,00 R120,00 R190,00 AKASIA/ORCHARDS/ROSSLYN PTA CBD R200,00 GROENKLOOF/PTA WEST/SABS PTA CBD R100,00 R100,00 R120,00 LONG DISTANCE PICK-UPS & DROP-OFFS PRETORIA/TSHWANE TO:- OR TAMBO AIRPORT/BRYANSON FOURWAYS/SANDTON/ROSEBANK/BRAAMFONTEIN/JOHANNESBURG/RANDBURG R350,00 R350.00 R1500.00 SOWETO/EASTRAND/GERMISTONC/CULLINAN/BRONKOR/CENTURION/ROOIHUISKRAAL/PRETORI A EAST/MAMELODI/GA-RANKUWA/SOSHANGUVE/MABOPANE R200,00 R400,00 R400,00 R450,00 R1600,00 R120,00 ATTERIDGEVILLE VANDERBIJLPARK R950,00 R950,00 MAGALIES R1750,00 SUN CITY R1500,00 R1850,00 LOCAL AND SURROUNDING AREAS PICK-UP DROP-OFF 1PAX 2PAX 3PAX BOSMAN/MAGNOLIA BOSMAN/MAGNOLIA GEZINA WAVERLY/EASTLYNNE/GORENKLOOF/SABS/PRETORIA WEST /PTA CBD R100,00 R120,00 THESE AUTHORITY AND CONDITIONS CONTAINED MAY BE REVIEWED AT ANY TIME. R100,00 OP.8387453. (2) MATENTSHI MM ID NO 6107115362086. (3) DISTRICT: PRETORIA. POSTAL ADDRESS: 1298 BLOCK L, SOSHANGUVE, 0152. (4) NEW APPLICATION. (5) 1 X 16 PASSENGERS. (6) THE CONVEYANCE OF OTHER. (7 (7) AUTHORITY: THE CONVEYANCE OF: EDUCATION AND CHARTER SERVICE: NATIONAL ROUTE CODE: BOARD ROUTE CODE: 8945688 DESTINATION:TO HAAKDOORN, LONA CONVENT SCHOOL AT PRETORIA UNDER THSWANE METRO. ORIGIN: FROM SOSHANGUVE. LONA CONVENT AND GENERAL JAQUES PIENAAR PRIMARY SCHOL AT PRETORIA UNDER THEWADO VENT AND GENERAL DAGUES FIENAAR FRIMAR SCHOOL AT PRETORIA UNDER THEWADE CONVENT AND GENERAL DAGUES FIENAAR FRIMAR SCHOOL AT PRETORIA UNDER THEWADE CONVENT AND SUPERVISORS BETWEEN FLACES OF DESCRIPTION: EDUCATION SERVICES IS SPECIFICALLY FOR THE CONVEYANCE OF LEARNERS, STUDENTS, PRE-SCHOOL CHILDREN, AND SUPERVISORS BETWEEN FLACES OF RESIDENCE (THEIR) AND EDUCATION, INSTITUTIONS. TIME-TABLES: THE SCHEDULES FOR THIS SERVICE IS AS FOLLOWS: DEPARTURE TIMES: 04H40 AM AND 07H20 AM. RETURN TIMES: 14H15 PM AND 16H45 PM. DETAILED ROUTE DESCRIPTION: STARTING FOINT FROM HOUSE NO.1298 BLOCK L SOSHANGUVE AT 04:40, TURN RIGHT ONTO MATLALA STREET THEN LEFT TO COLLECT LEARNER NO.2 AT HOUSE NO.443 AT 05:00 THEN DRIVE STRAIGHT TO COLLECT LEARNER NO.2 AT HOUSE NO.443 AT 05:00 THEN LEARNER NO.3 AT HOUSE NO.1968 BLOCK H AT 05:10, THEN LEARNER NO.4 AT HOUSE NO.890 BLOCK H AT 05:25 AND THEN LEARNER NO.5 AT HOUSE NO.463 AT 05:60 A AT 05:35 AND LEARNER NO.6 AT HOUSE NO.1392 BB, LEARNER NO.7 AT HOUSE NO.128 BLOCK AA AT 05:43 AND LEARNER NO.8 AT HOUSE NO.70 BLOCK TO BLOCK CC AT 05:46, LEARNER NO.9 AT HOUSE NO.2033 BLOCK F AT 05:55 THEN LEARNER NO.10 AT HOUSE NO.1470 BLOCK F AT 06:02, LEARNER NO.11 AT HOUSE NO.522 BLOCK UU AT 06:10 AND LEARNER NO.12 THOUSE NO.2033 BLOCK X X AT 06:20 AND LEARNER NO.13 AT HOUSE NO.7268133 BLOCK XX AT 06:20 AND LEARNER NO.14 AT HOUSE NO.7268133 BLOCK XX AT 06:50 AND TURN RIGHT INTO M17 TOWARDS GA-RANKUWA ROAD, THEN TURN RIGHT ONTO M20, THEN TURN RIGHT INTO M50 TO PRETORIA OFF RAMF TO R566 TOWARDS ONDERSEPOORT THEN TURN RIGHT INTO M8 TROUW STREET TO ARRIVE AT 07:20 AT LONG CONPETORIA , THEN TURN RIGHT INTO M8 TROUW STREET TO ARRIVE AT 07:20 AT LONA CONVENT SCHOOL 70 OFFLOAL ALERTNER AND RETURN BACK USING THE SAME ROAD TO JOIN R566 AND THERN TURN LEFT ONTO R101 PAUL KRUGER ROAD TO 71:5, TURN RIGHT INTO M8 TROUW STREET TO ARRIVE AT 07:20 AT LONA CONVENT SCHOOL , AFTER TOWARDS HAARTEBEESPOORT THEN TURN RIGHT INTO 6H STREET TOWARD STREET TOWARDS HAARTEBEESPORT THEN TURN RIGHT INTO 6 LEARNER ARRIVE AT 16:45. LEARNER ARRIVE AT 16:45. SERVICES CONDITIONS IMPOSED BY BOARD: 1. THIS OPERATING LICENCE IS SUBJECT TO ALL THE RELEVANT PROVISIONS OF THE GAUTENG PUBLIC PASSENGER ROAD TRANSPORT ACT 7 OF 2001, THE GAUTENG PUBLIC PASSENGER ROAD TRANSPORT REGULATIONS OF 2002, THE NATIONAL LAND TRANSPORT TRANSITION ACT 22 OF 2000, NATIONAL ROAD TRAFFIC ACT 93 OF 1996, REGULATIONS IN TERMS OF NATIONAL ROAD TRAFFIC ACT, 1996 AND ALL BY-LAWS RELEVANT TO THE LOCAL AUTHORITIES WHERE THE OPERATOR OPERATES. 2 A VALUE CERTIFICATE OF FITNESS (COF) MUST BE SUBMITTED TO THE BOARD SUCH 2. A VALID CERTIFICATE OF FITNESS (COF) MUST BE SUBMITTED TO THE BOARD SUCH

A CERTITICATE SHALL BE RE-EVALUATED ANNUALLY. 3. THE PERMIT HOLDER SHALL HAVE PUBLIC PASSENGER LIABILITY INSURANCE IN SUCH AMOUNTS AS DETERMINED BY THE BOARD, WHICH SHALL BE VALID FOR THE DURATION OF THE PERIOD OF THE OPERATING LICENCE AND WHICH SHALL BE AVAILABLE IN THE VEHICLE FOR INSPECTION AT ALL TIMES. 4. THE DISTINGUISHING MARK ISSUED WITH THE OPERATING LICENCE MUST BE DISPLAYED ON THE VEHICLE AT ALL TIMES IN THE MANNER PRESCRIBED. 5. THE DRIVER OF THE VEHICLE MUST BE IN POSSESSION OF A VALID PROFESSIONAL DEPUTING DEFMIT (PEDD) 5. THE DRIVER OF THE VEHICLE MUST BE IN FOSSESSION OF A VALLE PROFESSIONAL DRIVING PERMIT (PRDP). 6. THE OPERATOR IS ALSO ALLOWED TO TRANSPORT INDIVIDUALS OR GROUPS OF PASSENGERS (LEARNERS AND EDUCATORS) ON UNSCHEDULED TRIPS TO AND FROM THEIR EDUCATIONAL INSTITUTION, THAT ARE CONCERNED EXCLUSIVELY WITH EDUCATION-RELATED ACTIVITIES. 7. AT ALL TIMES THE HOLDER OF THIS OPERATING LICENCE MUST KEEP IN THE VEHICLE AND COMPLETE A PASSENGER LIST AS PRESCRIBED. (NAME OF PASSENGER, CONTACT PERSON, CONTACT NUMBER AND ADDRESS). 8. THE VEHICLE THAT WAS APPROVED FOR THE OPERATIONS MAY NOT BE ALTERED WITHOUT BOARDES APPROVAL 9. THE AUTHORITY AND CONDITIONS CONTAINED HEREIN MAY BE REVIEWED AT ANY TIME. NOTE: THESE CONDITIONS MUST BE DISPLAYED WITHIN THE VEHICLE THE CONVEYANCE OF CHARTER TYPE SERVICE: NATIONAL ROUTE CODE: BOARD ROUTE CODE: 8945688 DESTINATION: TO POINTS WITH A COMMON DESTINATION WITHIN THE BOUNDARIES OF THE REPUBLIC OF SOUTH AFRICA AND BACK TO POINTS WITHIN THE PROVINCE OF GAUTENG ORIGIN: FROM POINTS SITUATED WITHIN THE PROVINCE OF GAUTENG DESCRIPTION: TRIPS MUST BE BETWEEN POINTS SITUATED WITHIN THE PROVINCE OF GAUTENG TO POINTS WITH A COMMON DESTINATION WITHIN THE BOUNDARIES OF THE REPUBLIC OF SOUTH AFRICA AND THE SAME GROUP BACK TO THE STARTING POINTS WITHIN THE PROVINCE OF GAUTENG. WITHIN THE PROVINCE OF GAUTENG. TIME TABLES: PRE-ARRANGED TRIPS 1. THIS OPERATING LICENCE IS SUBJECT TO ALL THE RELEVANT PROVISIONS OF THE GAUTENG PUBLIC PASSENGER ROAD TRANSPORT ACT 7 OF 2001, THE GAUTENG PUBLIC PASSENGER ROAD TRANSPORT REGULATIONS OF 2002, THE NATIONAL LAND TRANSPORT TRANSITION ACT 22 OF 2000, NATIONAL ROAD TRAFFIC ACT 93 OF 1996, REGULATIONS IN TERMS OF NATIONAL ROAD TRAFFIC ACT, 1996 AND ALL BY-LAWS RELEVANT TO THE LOCAL AUTHORITIES WHERE THE OPERATOR OPERATES. 2. A VALID CERTIFICATE OF FITNESS (COF) MUST BE SUBMITTED TO THE BOARD SUCH A CERTIFICATE SHALL BE RE-EVALUATED ANNUALLY. 3. THE VEHICLE THAT WAS APPROVED FOR THE OPERATIONS MAY NOT BE ALTERED WITHOUT BOARDÆS APPROVAL. 3. THE VEHICLE THAT WAS APPROVED FOR THE OPERATIONS MAY NOT BE ALTERED WITHOUT BOARDÆS APPROVAL. 4. THE PERMIT HOLDER SHALL HAVE PUBLIC PASSENGER LIABILITY INSURANCE IN SUCH AMOUNTS AS DETERMINED BY THE BOARD, WHICH SHALL BE VALID FOR THE AVAILABLE IN THE VEHICLE FOR INSPECTION AT ALL TIMES. 5. THE DISTINGUISHING MARK ISSUED WITH THE OPERATING LICENCE MUST BE DISPLAYED ON THE VEHICLE AT ALL TIMES IN THE MANNER PRESCRIBED. 6. THE DRIVER OF THE VEHICLE MUST BE IN POSSESSION OF A VALID PROFESSIONAL DEDUNC DEPENTT (DEDD) 6. THE DRIVER OF THE VEHICLE MUST BE IN POSSESSION OF A VALID PROFESSIONAL DRIVING PERMIT (PRDP). 7. THIS SERVICE IS FOR THE CONVEYANCE OF GROUPS OF PASSENGERS ON PRE-ARRANGED TRIPS INCLUDING SPECIAL EVENTS WITH A CHAUFFER DRIVEN VEHICLE. 8. A ææSPECIAL EVENTÆÆ MEANS A CULTURAL, MARRIAGE, FUNERALS, RELIGIOUS, SPORTING (SUPPORTERS OR PARTICIPANTS), RECREATIONAL EVENT, OR ANY ENTERTAINMENT, CONFERENCE, EXHIBITION OR SHOW, WHICH IS TO OCCUR OR BE HELD ON A SPECIFIC DAY OR A NUMBER OF SPECIFIC CONSECUTIVE DAYS AT A PREDETERMINED VENUE OR VENUES; 9. THE VEHICLE MUST BE MARKED IN THE PRESCRIBED MANNER. 10. IN THE CASE OF A LONG DISTANCE SERVICE THE HOLDER MUST KEEP IN THE VEHICLE AND COMPLETE A PASSENGER LIST AS PRESCRIBED. (NAME OF PASSENGER, CONTACT PERSON, CONTACT NUMBER AND ADDRESS) THE AUTHORITY AND CONDITIONS CONTAINED HEREIN MAY BE REVIEWED AT ANY TIME. NOTE: THESE CONDITIONS MUST BE DISPLAYED WITHIN THE VEHICLE OP.8387458. (2) MATLALA MM ID NO 4512255513087. (3) DISTRICT: PR POSTAL ADDRESS: 11993 MAMELODI EAST, PO RETHABILE, 0122. (4) NEW APPLICATION. (5) 2 X 15 PASSENGERS. (6) THE CONVEYANCE OF OTHER. (7) (3) DISTRICT: PRETORIA. AUTHORITY: THE CONVEYANCE OF: CHARTER TYPE SERVICE: NATIONAL ROUTE CODE: BOARD ROUTE CODE: 8945690 DESTINATION: TO POINTS WITH A COMMON DESTINATION WITHIN THE BOUNDARIES OF THE REPUBLIC OF SOUTH AFRICA AND BACK TO POINTS WITHIN THE PROVINCE OF GAUTENG ORIGIN: FROM POINTS SITUATED WITHIN THE PROVINCE OF GAUTENG DESCRIPTION: TRIPS MUST BE BETWEEN POINTS SITUATED WITHIN THE PROVINCE OF GAUTENG TO POINTS WITH A COMMON DESTINATION WITHIN THE BOUNDARIES OF THE REPUBLIC OF SOUTH AFRICA AND THE SAME GROUP BACK TO THE STARTING POINTS

WITHIN THE PROVINCE OF GAUTENG TIME-TABLES: PRE-ARRANGED TRIPS SERVICE CONDITIONS IMPOSED BY THE BOARD: 1. THIS OPERATING LICENCE IS SUBJECT TO ALL THE RELEVANT PROVISIONS OF THE GAUTENG PUBLIC PASSENGER ROAD TRANSPORT ACT 7 OF 2001, THE GAUTENG PUBLIC PASSENGER ROAD TRANSPORT REGULATIONS OF 2002, THE NATIONAL LAND TRANSPORT TRANSITION ACT 22 OF 2000, NATIONAL ROAD TRAFFIC ACT 93 OF 1996, REGULATIONS IN TERMS OF NATIONAL ROAD TRAFFIC ACT, 1996 AND ALL BY-LAWS RELEVANT TO THE LOCAL AUTHORITIES WHERE THE OPERATOR OPERATES. 2. A VALID CERTIFICATE OF FITNESS (COF) MUST BE SUBMITTED TO THE BOARD ON AN ANNUAL BASIS ONE YEAR FROM THE DATE OF ISSUE. 3. THE VEHICLE THAT WAS APPROVED FOR THE OPERATIONS MAY NOT BE ALTERED WITHOUT BOARD'S APPROVAL 4. THE PERMIT HOLDER SHALL HAVE PUBLIC PASSENGER LIABILITY INSURANCE IN WITHIN THE PROVINCE OF GAUTENG 4. THE PERMIT HOLDER SHALL HAVE PUBLIC PASSENGER LIABILITY INSURANCE IN SUCH AMOUNTS AS DETERMINED BY THE BOARD, WHICH SHALL BE VALID FOR THE DURATION OF THE PERIOD OF THE OPERATING LICENCE AND WHICH SHALL BE AVAILABLE IN THE VEHICLE FOR INSPECTION AT ALL TIMES. 5.THE DISTINGUISING MARK ISSUED WITH THE OPERATING LICENSE MUST BE DISPLAYED ON THE VEHICLE AT ALL TIMES IN THE MANNER PRESCRIBED. 6. THE DRIVER OF THE VEHICLE MUST BE IN POSSESSION OF A VALID PROFESSIONAL DEPUNC (PERMIT (PEDR) 6. THE DRIVER OF THE VEHICLE MUST BE IN POSSESSION OF A VALID PROFESSIONAL DRIVING PERMIT (PRDP). 7. THIS SERVICE IS FOR THE CONVEYANCE OF GROUPS OF PASSENGERS ON PRE-ARRANGED TRIPS INCLUDING SPECIAL EVENTS WITH A CHAUFFER DRIVEN VEHICLE. 8. A SPECIAL EVENT MEANS A CULTURAL, MARRIAGE, FUNERALS, RELIGIOUS, SPORTING (SUPPORTERS OR PARTICIPANTS), RECREATIONAL EVENT, OR ANY ENTERTAINMENT, CONFERENCE, EXHIBITION OR SHOW, WHICH IS TO OCCURE OR TO BE HELD ON A SPECIFIC DAY OR A NUMBER OF SPECIFIC CONSECUTIVE DAYS AT A PREDETERMINED VENUE OR VENUES; 9. IN THE CASE OF A LONG DISTANCE SERVICE THE HOLDER MUST KEEP IN THE VEHICLE AND COMPLETE A PASSENGER LIST AS PRESCRIBED. (NAME OF PASSENGER, CONTACT PERSON, CONTACT NUMBER AND ADDRESS) 10.THE AUTHORITY AND CONDITIONS CONTAINED HEREIN MAY BE REVIEWED AT ANY TIME. TIME. OP.8387483. (2) BUSCOR (PTY) LTD T/A PRO TOURS ID NO 200001887807. (3) DISTRICT: PRETORIA. POSTAL ADDRESS: P O BOX 1319, NELSPRUIT, NELSPRUIT, 1200. (4) ADDITIONAL VEHICLE. (5) 3 X 59 PASSENGERS. (6) THE CONVEYANCE OF OTHER. (7) AUTHORITY: THE CONVEYANCE OF: TOURIST SERVICE AND CHARTER TYPE SERVICE: NATIONAL ROUTE CODE: BOARD ROUTE CODE: NOTE: THESE CONDITIONS MUST BE DISPLAYED WITHIN THE VEHICLE. BOARD ROUTE CODE: 8926371 DESTINATION: TO ALL TOURIST ATTRACTIONS WITHIN THE REPUBLIC OF SOUTH DESTINATION: TO ALL TOURIST ATTRACTIONS WITHIN THE REPUBLIC OF SOUTH AFRICA. ORIGIN: FROM POINTS WITHIN GAUTENG DESCRIPTION: TOURIST AND THEIR PERSONAL EFFECTS FROM POINTS WITHIN GAUTENG TO TOURIST ATTRACTIONS WITHIN THE REPUBLIC OF SOUTH AFRICA AND RETURN. TIME TABLES: ON PRE-ARRANGED TRIPS SERVICE CONDITIONS IMPOSED BY THE BOARD: 1. THIS OPERATING LICENSE IS SUBJECT TO ALL THE RELEVANT PROVISIONS OF THE GAUTENG PUBLIC PASSENGER ROAD TRANSPORT ACT 7 OF 2001, THE GAUTNEG PUBLIC PASSENGER ROAD TRANSPORT REGULATIONS OF 2002, THE NATIONAL LAND TRANSPORT TRANSITION ACT 22 OF 2000,NATIONAL ROAD TRAFFIC ACT 93 OF 1996, REGULATIONS IN TERMS OF NATIONAL ROAD TRAFFIC ACT, 1996 AND ALL BY-LAWS RELEVANT TO THE LOCAL AUTHORITIES WHERE THE OPERATOR OPERATES. 2. A VALID CERTIFICATE OF FITNESS (COF) MUST BE SUBMITTED TO THE BOARD, SUCH A CERTIFICATE OF FITNESS (COF) MUST BE SUBMITTED TO THE BOARD, SUCH A CERTIFICATE SHALL BE RE-EVALUATED ANNUALLY. 3. THE PERMIT HOLDER SHALL HAVE PUBLIC PASSENGER LIABILITY INSURANCE IN SUCH AMOUNTS AS DETEMINED BYTHE BOARD, WHICH SHALL BE VALID FOR THE DURATION OF THE PERIOD OF THE OPERATING LICENSE AND WHICH SHALL BE AVAILABLE IN THE VEHICLE FOR INSPECTION AT ALL TIMES. 4. THE DISTINGUISHING MARK ISSUED WITH THE OPERATING LICENSE MUST BE DISPLAYED ON THE VEHICLE AT ALL TIMES IN THE MANNER PRESCRIBED. 5. THE DRIVER OF THE VEHICLE MUST BE IN POSSESSION OF A VALID PROFESSIONAL DRIVING PERMIT (PRDP). AFRICA. DRIVING PERMIT (PRDP). 6. NO DAILY SCHEDULED SERVICES OPERATING IN ACCORDANCE WITH A TIMETABLE WILLBE UNDERTAKEN BY THE HOLDER OF THIS OPERATING LICENSE IN TERMS OF THIS AUTHORITY FROM ANY POINT REFERRED TO IN THE SAID AUTHORITY TO ANY OTHER POINT RFERRED TO HEREIN. 7. THE TOURIST/S TRAVEL IN A GROUP AND ALL TOURIST COMPRISING SUCH A GROUP SHALL EMBARK AND DISEMBARK AS A GROUP AT THE SAME POINT NOT WITHSTANDING THAT THE POINT OF EMBARKING MAY DIFFER FROM DISEMBARKING. 8. WHEN TOURIST/S ARE CONVEYED THE DRIVER OF THE VEHICLE TO WHICH THIS OPERATING LICENSE RELATES OR ANY OTHER PERSON ACCOMPANYING THE TOURIST, FURNISHES SUCH TOURIST WITH INFORMATION OR COMMENTS WITH REGARD TO ANY MATTER, SUCH DRIVER OR SUCH OTHER PERSON MUST BE REGISTERED AS A TOURIST GUIDE FOR THE RELEVANT GEOGRAPHICAL AREA IN WHICH THE CONVEYANCE TAKES PLACE OR BE REGISTERED AS A SPECIALIST TOUR GUIDE (SECTION 21 OF THE DRIVING PERMIT (PRDP).

TOURISM ACT) TOUR GUIDE APPROPRIATE TO THAT AREA OR RELEVANT MATTER. (IN THE CASE OF A VEHICLE TRANSPORTING LESS THAN NINE PASSENGERS THE DRIVER CAN ALSO ACT AS THE TOUR GUIDE PROVIDED THAT HE/SHE IS QUALIFIED TO DO SO). 9.THE VEHICLE THAT WAS APPROVED FOR THE OPERATIONS MAY NOT ALTERED WITHOUT BOARD'S APPROVAL. THE AUTHORITY AND CONDITIONS CONTEINED HERIN MAY BE REVIEWED AT ANY TIME.. THE CONVEYANCE OF: CHARTER TYPE SERVICE: NATIONAL ROUTE CODE: NATIONAL ROUTE CODE: BOARD ROUTE CODE: 8926371 DESTINATION: TO POINTS WITH A COMMON DESTINATION WITHIN THE BOUNDARIES OF THE REPUBLIC OF SOUTH AFRICA AND BACK TO POINTS WITHIN THE PROVINCE OF GAUTENG ORIGIN: FROM POINTS SITUATED WITHIN THE PROVINCE OF GAUTENG DESCRIPTION: TRIPS MUST BE BETWEEN POINTS SITUATED WITHIN THE PROVINCE OF GAUTENG TO POINTS WITH A COMMON DESTINATION WITHIN THE BOUNDARIES OF THE REPUBLIC OF SOUTH AFRICA AND THE SAME GROUP BACK TO THE STARTING POINTS WITHIN THE PROVINCE OF GAUTENG TIME-TABLES: PRE-ARRANGED TRIPS CEDUCE CONDETENCE INFORMED DU THE BOUNDARIES TIME-TABLES: PRE-ARRANGED TRIPS SERVICE CONDITIONS IMPOSED BY THE BOARD: 1. THIS OPERATING LICENSE IS SUBJECT TO ALL THE RELEVANT PROVISIONS OF THE GAUTENG PUBLIC PASSENGER ROAD TRANSPORT ACT 7 OF 2001, THE GAUTENG PUBLIC PASSENGER ROAD TRANSPORT REGULATIONS OF 2002, THE NATIONAL LAND TRANSPORT TRANSITION ACT 22 OF 2000,NATIONAL ROAD TRAFFIC ACT 93 OF 1996, REGULATIONS IN TERMS OF NATIONAL ROAD TRAFFIC ACT, 1996 AND ALL BY-LAWS RELEVANT TO THE LOCAL AUTHORITIES WHERE THE OPERATOR OPERATES. 2. A VALID CERTIFICATE OF FITNESS (COF) MUST BE SUBMITTED TO THE BOARD, SUCH A CERTIFICATE SHALL BE RE-EVALUATED ANNUALLY BY THE BOARD. 3. THE VEHICLE THAT WAS APPROVED FOR THE OPERATIONS MAY NOT BE ALTERED WITHOUT BOARD'S APPROVAL 4. THE PERMIT HOLDER SHALL HAVE PUBLIC PASSENGER LIABILITY INSURANCE IN 3. THE VEHICLE THAT WAS APPROVED FOR THE OPERATIONS MAY NOT BE ALTERED WITHOUT BOARD'S APPROVAL 4. THE PERMIT HOLDER SHALL HAVE PUBLIC PASSENGER LIABILITY INSURANCE IN SUCH AMOUNTS AS DETERMINED BY THE BOARD, WHICH SHALL BE VALID FOR THE DURATION OF THE PERIOD OF THE OPERATING LICENCE AND WHICH SHALL BE AVAILABLE IN THE VEHICLE FOR INSPECTION AT ALL TIMES. 5. THE DISTINGUISHING MARK ISSUED WITH THE OPERATING LICENSE MUST BE DISPLAYED ON THE VEHICLE AT ALL TIMES IN THE MANNER PRESCRIBED. 6. THE DRIVER OF THE VEHICLE MUST BE IN POSSESSION OF A VALID PROFESSIONAL DRIVING PERMIT (PRDP). 7. THIS SERVICE IS FOR THE CONVEYANCE OF GROUPS OF PASSENGERS ON PRE-ARRANGE TRIPS INCLUDING SPECIAL EVENTS WITH A CHAUFFER DRIVEN VEHICLE. 8.A "SPECIAL EVENT" MEANS A CULTURAL, MARRIAGE, FUNERALS, RELIGIOUS, SPORTING (SUPPORTERS OR PARTICIPANTS), RECREATIONAL EVENT, OR ANY ENTERTAINMENT, CONFERENCE, EXHIBITION OR SHOW, WHICH IS TO OCCUR OR BE HELD ON A SPECIFIC DAY OR A NUMBER OF SPECIFIC CONSECUTIVE DAYS AT A PREDETERMINED VENUE OR VENUES; 9.THE VEHICLE MUST BE MARKED IN THE PRESCRIBED MANNER. 10. IN THE CASE OF AL ONG DISTANCE SERVICE THE HOLDER MUST KEEP IN THE VEHICLE AND COMPLETE A PASSENGER LIST AS PRESCRIBED. (NAME OF PASSENGER, CONTACT PERSON, CONTACT NUMBER AND ADDRESS) 11. THE AUTHORITY AMD CONDITIONS CONTAINED HERIN MAY BE REVIEWED AT ANY TIME. TIME. THESE CONDITIONS MUST BE DISPLAYED WITHIN THE VEHICLE. OP.8387486. (2) MAKHURA MJ ID NO 7209105421085. (3) DISTRICT: PRETORIA. POSTAL ADDRESS: BLOCK 22 ROOM 302, VERGENOEG, SAULSVILLE, 0125. (4) NEW APPLICATION. (5) 1 X 23 PASSENGERS. (6) THE CONVEYANCE OF OTHER. (7) AUTHORITY: THE CONVEYANCE OF: CHARTER TYPE SERVICE: NATIONAL ROUTE CODE: BOARD ROUTE CODE: 8945689 DESTINATION: TO POINTS WITH A COMMON DESTINATION WITHIN THE BOUNDARIES OF THE REPUBLIC OF SOUTH AFRICA AND BACK TO POINTS WITHIN THE PROVINCE OF GAUTENG ORIGIN: FROM POINTS SITUATED WITHIN THE PROVINCE OF GAUTENG DESCRIPTION: TRIPS MUST BE BETWEEN POINTS SITUATED WITHIN THE PROVINCE OF GAUTENG TO POINTS WITH A COMMON DESTINATION WITHIN THE BOUNDARIES OF THE REPUBLIC OF SOUTH AFRICA AND THE SAME GROUP BACK TO THE STARTING POINTS WITHIN THE PROVINCE OF GAUTENG TIME-TABLES: PRE-ARRANGED TRIPS TIME-TABLES: PRE-ARRANGED TRIPS SERVICE CONDITIONS IMPOSED BY THE BOARD: 1. THIS OPERATING LICENCE IS SUBJECT TO ALL THE RELEVANT PROVISIONS OF THE GAUTENG PUBLIC PASSENGER ROAD TRANSPORT ACT 7 OF 2001, THE GAUTENG PUBLIC PASSENGER ROAD TRANSPORT REGULATIONS OF 2002, THE NATIONAL LAND TRANSPORT TRANSITION ACT 22 OF 2000,NATIONAL ROAD TRAFFIC ACT 93 OF 1996, REGULATIONS IN TERMS OF NATIONAL ROAD TRAFFIC ACT, 1996 AND ALL BY-LAWS RELEVANT TO THE LOCAL AUTHORITIES WHERE THE OPERATOR OPERATES. 2. A VALID CERTIFICATE OF FITNESS (COF) MUST BE SUBMITTED TO THE BOARD ON AN ANNUAL BASIS ONE YEAR FROM THE DATE OF ISSUE. 3. THE VEHICLE THAT WAS APPROVED FOR THE OPERATIONS MAY NOT BE ALTERED

WITHOUT BOARD'S APPROVAL 4. THE PERMIT HOLDER SHALL HAVE PUBLIC PASSENGER LIABILITY INSURANCE IN SUCH AMOUNTS AS DETERMINED BY THE BOARD, WHICH SHALL BE VALID FOR THE DURATION OF THE PERIOD OF THE OPERATING LICENCE AND WHICH SHALL BE AVAILABLE IN THE VEHICLE FOR INSPECTION AT ALL TIMES. 5.THE DISTINGUISING MARK ISSUED WITH THE OPERATING LICENSE MUST BE DISPLAYED ON THE VEHICLE AT ALL TIMES IN THE MANNER PRESCRIBED. 6. THE DRIVER OF THE VEHICLE MUST BE IN POSSESSION OF A VALID PROFESSIONAL DRIVING PERMIT (PRDP). 7. THIS SERVICE IS FOR THE CONVEYANCE OF GROUPS OF PASSENGERS ON PRE-ARRANGED TRIPS INCLUDING SERVICE FURNIES. DRIVING PERMIT (PRDP). 7. THIS SERVICE IS FOR THE CONVEYANCE OF GROUPS OF PASSENGERS ON PRE-ARRANGED TRIPS INCLUDING SPECIAL EVENTS WITH A CHAUFFER DRIVEN VEHICLE. 8. A SPECIAL EVENT MEANS A CULTURAL, MARRIAGE, FUNERALS, RELIGIOUS, SPORTING (SUPPORTERS OR PARTICIPANTS), RECREATIONAL EVENT, OR ANY ENTERTAINMENT, CONFERENCE, EXHIBITION OR SHOW, WHICH IS TO OCCURE OR TO BE HELD ON A SPECIFIC DAY OR A NUMBER OF SPECIFIC CONSECUTIVE DAYS AT A PREDETERMINED VENUE OR VENUES; 9. IN THE CASE OF A LONG DISTANCE SERVICE THE HOLDER MUST KEEP IN THE VEHICLE AND COMPLETE A PASSENGER LIST AS PRESCRIBED. (NAME OF PASSENGER, CONTACT PERSON, CONTACT NUMBER AND ADDRESS) 10.THE AUTHORITY AND CONDITIONS CONTAINED HEREIN MAY BE REVIEWED AT ANY TIME. TIME. NOTE: THESE CONDITIONS MUST BE DISPLAYED WITHIN THE VEHICLE. OP.8387502. (2) MANZANA R ID NO 6612280471083. (3) DISTRICT: WONDERBOOM. POSTAL ADDRESS: 5421 NELLMAPUIS, EXT. 4, MAMELODI EAST, ((4) CHANGE OF PARTICULARS, PERMIT NO. 1004066/2 FROM MANZANA R (14 X PASSENGERS, DISTRICT: WONDERBOOM). (5) 1 X 14 PASSENGERS. (6) THE CONVEYANCE OF TAXI PASSENGERS. (7) AUTHORITY: Permit No. 1004066/2 FROM NELLMAPTUS TO DEPENDERCOM 0162. FROM NELLMAPIUS TO DENNEBOOM. 1.1 FROM THE SAID STARTING POINTS, BETWEEN THE HOUR 20H00-03H00 TO ANY PLACE IN MAMELODI AND NELLMAPUIS ON WEEKDAYS, MONDAY TO FRIDAY.
1.2 FROM ANY PLACE IN MAMELODI AND NELLMAPIUS FOR 24 HOURS, TO ANY WHERE IN MAMELODI AND NELLMAPIUS ONLY ON SUNDAYS AND PUBLIC HOLIDAYS. 2. CONDITIONS: CONDITIONS:
 THE OPERATOR SHALL COMPLY WITH ALL THE RELEVANT ACTS.
 THE PERMIT SHALL BE RENEWABLE YEARLY, AFTER THE DATE ISSUED AND CAN BE REVIEWED AT ANY TIME.
 THE PERMIT IS NOT TRANSFERABLE.
 THE PERMIT SHALL NOT BE RENTED OUT.
 THE OPERATOR SHALL AT ALL TIMES COMPLY WITH THE CONSTITUTION OF HIS/HER ASSOCIATION. 2.6 THE OPERATOR SHALL IN HIS/HER POSSESSION CARRY A VALID PASSENGER LIABILITY INSURANCE DOCUMENTS.
2.7 THE VEHICLE SHALL AT ALL TIMES HAVE IDENTIFICATION MARKS (STICKER & LIGHT). OP.8387519. (2) BUSCOR (PTY) LTD T/A PRO TOURS ID NO 200001887807. (3) DISTRICT: PRETORIA. POSTAL ADDRESS: P O BOX 1319, NELSPRUIT, NELSPRUIT, 1200. (4) CHANGE OF PARTICULARS, PERMIT NO. 7014097/1 FROM BUSCOR (PTY) LTD T/A PRO TOURS (53 X PASSENGERS, DISTRICT: PRETORIA). (5) 1 X 53 PASSENGERS. (6) THE CONVEYANCE OF OTHER. (7) AUTHORITY: Permit No. 7014097/1 THE CONVEYANCE OF: TOURIST SERVICE AND CHARTER TYPE SERVICE: THE CONVEYANCE OF: T NATIONAL ROUTE CODE: BOARD ROUTE CODE:2111524 DESTINATION: TO ALL TOURIST ATTRACTIONS WITHIN THE REPUBLIC OF SOUTH AFRICA. ORIGIN: FROM POINTS WITHIN GAUTENG DESCRIPTION: TOURIST AND THEIR PERSONAL EFFECTS FROM POINTS WITHIN GAUTENG TO TOURIST ATTRACTIONS WITHIN THE REPUBLIC OF SOUTH AFRICA AND RETURN. TIM TABLES: ON PRE-ARRANGED TRIPS TIME TABLES: ON PRE-ARRANGED TRIPS SERVICE CONDITIONS IMPOSED BY THE BOARD: 1. THIS OPERATING LICENSE IS SUBJECT TO ALL THE RELEVANT PROVISIONS OF THE GAUTENG PUBLIC PASSENGER ROAD TRANSPORT ACT 7 OF 2001, THE GAUTINEG PUBLIC PASSENGER ROAD TRANSPORT REGULATIONS OF 2002, THE NATIONAL LAND TRANSPORT TRANSITION ACT 22 OF 2000, NATIONAL ROAD TRAFFIC ACT 93 OF 1996, REGULATIONS IN TERMS OF NATIONAL ROAD TRAFFIC ACT, 1996 AND ALL BY-LAWS RELEVANT TO THE LOCAL AUTHORITIES WHERE THE OPERATOR OPERATES. 2. A VALID CERTIFICATE OF FITNESS (COF) MUST BE SUBMITTED TO THE BOARD, SUCH A CERTIFICATE SHALL BE RE-EVALUATED ANNUALLY. 3. THE PERMIT HOLDER SHALL BE RE-EVALUATED ANNUALLY. 3. THE PERMIT HOLDER SHALL HAVE PUBLIC PASSENGER LIABILITY INSURANCE IN SUCH AMOUNTS AS DETEMINED BYTHE BOARD, WHICH SHALL BE VALID FOR THE DURATION OF THE PERIOD OF THE OPERATING LICENSE AND WHICH SHALL BE AVAILABLE IN THE VEHICLE FOR INSPECTION AT ALL TIMES. 4. THE DISTINGUISHING MARK ISSUED WITH THE OPERATING LICENSE MUST BE DISPLAYED ON THE VEHICLE AT ALL TIMES IN THE MANNER PRESCRIBED. 5. THE DRIVER OF THE VEHICLE MUST BE IN POSSESSION OF A VALID PROFESSIONAL

DRIVING PERMIT (PRDP). 6. NO DAILY SCHEDULED SERVICES OPERATING IN ACCORDANCE WITH A TIMETABLE WILLBE UNDERTAKEN BY THE HOLDER OF THIS OPERATING LICENSE IN TERMS OF THIS AUTHORITY FROM ANY POINT REFERRED TO IN THE SAID AUTHORITY TO ANY OTHER AUTHORITY FROM ANY POINT REFERRED TO IN THE SAID AUTHORITY TO ANY OTHER POINT RFERRED TO HEREIN. 7. THE TOURIST/S TRAVEL IN A GROUP AND ALL TOURIST COMPRISING SUCH A GROUP SHALL EMBARK AND DISEMBARK AS A GROUP AT THE SAME POINT NOT WITHSTANDING THAT THE POINT OF EMBARKING MAY DIFFER FROM DISEMBARKING. 8. WHEN TOURIST/S ARE CONVEYED THE DRIVER OF THE VEHICLE TO WHICH THIS OPERATING LICENSE RELATES OR ANY OTHER PERSON ACCOMPANYING THE TOURIST, FURNISHES SUCH TOURIST WITH INFORMATION OR COMMENTS WITH REGARD TO ANY MATTER, SUCH DRIVER OR SUCH OTHER PERSON MUST BE REGISTERED AS A TOURIST GUIDE FOR THE RELEVANT GEOGRAPHICAL AREA IN WHICH THE CONVEYANCE TAKES PLACE OR BE REGISTERED AS A SPECIALIST TOUR GUIDE (SECTION 21 OF THE TOURISM ACT) TOUR GUIDE APPROPRIATE TO THAT AREA OR RELEVANT MATTER. (IN THE CASE OF A VEHICLE TRANSPORTING LESS THAN NINE PASSENGERS THE DRIVER CAN ALSO ACT AS THE TOUR GUIDE PROVIDED THAT HE/SHE IS QUALIFIED TO DO SO). 9. THE VEHICLE THAT WAS APPROVED FOR THE OPERATIONS MAY NOT ALTERED WITHOUT BOARD'S APPROVAL. THE AUTHORITY AND CONDITIONS CONTEINED HERIN MAY BE REVIEWED AT ANY TIME THE AUTHORITY AND CONDITIONS CONTEINED HERIN MAY BE REVIEWED AT ANY TIME.. THE CONVEYANCE OF: CHARTER TYPE SERVICE: NATIONAL ROUTE CODE: BOARD ROUTE CODE: DESTINATION: TO POINTS WITH A COMMON DESTINATION WITHIN THE BOUNDARIES OF THE REPUBLIC OF SOUTH AFRICA AND BACK TO POINTS WITHIN THE PROVINCE OF GAUTENG ORIGIN: FROM POINTS SITUATED WITHIN THE PROVINCE OF GAUTENG DESCRIPTION: TRIPS MUST BE BETWEEN POINTS SITUATED WITHIN THE PROVINCE OF GAUTENG TO POINTS WITH A COMMON DESTINATION WITHIN THE BOUNDARIES OF THE REPUBLIC OF SOUTH AFRICA AND THE SAME GROUP BACK TO THE STARTING POINTS WITHIN THE PROVINCE OF GAUTENG TIME-TABLES: PRE-ARRANGED TRIPS SERVICE CONDITIONS IMPOSED BY THE BOARD. TIME-TABLES: PRE-ARRANGED TRIPS SERVICE CONDITIONS IMPOSED BY THE BOARD: 1. THIS OPERATING LICENSE IS SUBJECT TO ALL THE RELEVANT PROVISIONS OF THE GAUTENG PUBLIC PASSENGER ROAD TRANSPORT ACT 7 OF 2001, THE GAUTENG PUBLIC PASSENGER ROAD TRANSPORT REGULATIONS OF 2002, THE NATIONAL LAND TRANSPORT TRANSITION ACT 22 OF 2000, NATIONAL ROAD TRAFFIC ACT 93 OF 1996, REGULATIONS IN TERMS OF NATIONAL ROAD TRAFFIC ACT, 1996 AND ALL BY-LAWS RELEVANT TO THE LOCAL AUTHORITIES WHERE THE OPERATOR OPERATES. 2. A VALID CERTIFICATE OF FITNESS (COF) MUST BE SUBMITTED TO THE BOARD, SUCH A CERTIFICATE SHALL BE RE-EVALUATED ANNUALLY BY THE BOARD. 3. THE VEHICLE THAT WAS APPROVED FOR THE OPERATIONS MAY NOT BE ALTERED WITHOUT BOARD'S APPROVAL 4. THE PERMIT HOLDER SHALL HAVE PUBLIC PASSENGER LIABILITY INSURANCE IN SUCH AMOUNTS AS DETERMINED BY THE BOARD, WHICH SHALL BE VALID FOR THE DURATION OF THE PERIOD OF THE OPERATING LICENCE AND WHICH SHALL BE AVAILABLE IN THE VEHICLE FOR INSPECTION AT ALL TIMES. DURATION OF THE PERIOD OF THE OPERATING LICENCE AND WHICH SHALL BE DURATION OF THE PERIOD OF THE OPERATING LICENCE AND WHICH SHALL BE AVAILABLE IN THE VEHICLE FOR INSPECTION AT ALL TIMES. 5. THE DISTINGUISHING MARK ISSUED WITH THE OPERATING LICENSE MUST BE DISPLAYED ON THE VEHICLE AT ALL TIMES IN THE MANNER PRESCRIBED. 6. THE DRIVER OF THE VEHICLE MUST BE IN POSSESSION OF A VALID PROFESSIONAL DRIVING PERMIT (PRDP). 7. THIS SERVICE IS FOR THE CONVEYANCE OF GROUPS OF PASSENGERS ON PRE-ARRANGE TRIPS INCLUDING SPECIAL EVENTS WITH A CHAUFFER DRIVEN VEHICLE. 8.A "SPECIAL EVENT" MEANS A CULTURAL, MARRIAGE, FUNERALS, RELIGIOUS, SPORTING (SUPPORTERS OR PARTICIPANTS), RECREATIONAL EVENT, OR ANY ENTERTAINMENT, CONFERENCE, EXHIBITION OR SHOW, WHICH IS TO OCCUR OR BE HELD ON A SPECIFIC DAY OR A NUMBER OF SPECIFIC CONSECUTIVE DAYS AT A PREDETERMINED VENUE OR VENUES; 9. THE VEHICLE MUST BE MARKED IN THE PRESCRIBED MANNER. 10. IN THE CASE OF AL ONG DISTANCE SERVICE THE HOLDER MUST KEEP IN THE VEHICLE AND COMPLETE A PASSENGER LIST AS PRESCRIBED. (NAME OF PASSENGER, CONTACT PERSON, CONTACT NUMBER AND ADDRESS) 11. THE AUTHORITY AMD CONDITIONS CONTAINED HERIN MAY BE REVIEWED AT ANY TIME. TIME THESE CONDITIONS MUST BE DISPLAYED WITHIN THE VEHICLE.

GOODWOOD

Address to which representations must be submitted: The Secretary, Local Road Transportation Board, Private Bag X8, Goodwood, 7460, and the respective applicant.

Adres waarheen vertoë gerig moet word: Die Sekretaris, Plaaslike Padvervoerraad, Privaat Sak X8, Goodwood, 7460, en die betrokke applikant.

Full particulars in respect of each application are open to inspection at the Local Road Transportation Board's Office, 5 Magnolia, Valencia Park, 1201.

Volle besonderhede ten opsigte van elke aansoek lê ter insae by die Plaaslike Padvervoerraad se Kantoor, Magnolia 5, Valencia Park, 1201.

FROM/VAN: 2012/06/08 FROM/VAN: N551 TO/TOT: 2012/06/08 TO/TOT: N551 OP.8225038. (2) MPAKA KAYALETU K ID NO 7702255606083. (3) DISTRICT: CALEDON. POSTAL ADDRESS: PO BOX 460, KLEINMOND, KLEINMOND, 7195. (4) NEW APPLICATION. (5) 1 X 15 PASSENGERS. (6) THE CONVEYANCE OF TAXI PASSENGERS. (7) AUTHORITY: FROM KLEINMOND TAXI RANK 2R44 TURN RIGHT TO BETTY BAY ON R44 TO TURN LEFT TO PORTA ROAD AND BACK TO R44 TO PRINGLEBAY AND BACK TO R44 TO PRINGLEBAY AND TURN LEFT TO HANGKLEP WEG AND PASS WEG BACK TO R44 TO ROOIELS TO GORDONS BAY ON R44 TO TURN LEFT ON N2 TO KHAYELITSHA AND RETURN ON THE ROUTE. FROM KLEINMOND TAXI RANK TO TURN LEFT ON R43 AND TURN TO LEFT ONTO R43 TO BOTRIVER TO GRAVEL ROAD AND TURN RIGHT ON MAIN ROAD TURN LEFT ON WORCETE STREET TO GRABOU AND RETURN ON THE SAME ROAD. OP.8226307. (2) PALISO NELSON N ID NO 7406085407080. (3) DISTRICT: WORCESTER. POSTAL ADDRESS: 5 WILGE STREET, DE DOORNS, 6874 C/O DE DOORNS TAXI ASSOCIATION P.O. BOX 65, DE DOORNS, 6875. (4) CHANGE OF PARTICULARS, PERMIT NO. 1782442/1 FROM PALISO NELSON N (14 X PASSENGERS, DISTRICT: WORCESTER). (5) 1 X 14 PASSENGERS. (6) THE CONVEYANCE OF TAXI PASSENGERS. (7) AUTHORITY: Permit No. 1782442/1 H77 DE DOORNS N1 - WORCESTER _____ FROM STATION ROAD DE DOORNS LEFT INTO RETIEF STREET, RIGHT IN VOORTREKKER ROAD, LEFT IN MALHERBE ROAD ON R1435 RIGHT IN R1438 TO N1, RIGHT IN N1 TO WORCESTER LEFT HIGH STREET, LEFT IN ADDERLEY STREET TO THE BACK OF POST OFFICE RANK WORCESTER AND RETURN. ADDITIONAL AUTHORITY _____ CHARTER SERVICE _____ FROM POINTS SITUATED IN DE DOORNS WITHIN A RADIUS OF 20KM TO POINTS WITHIN THE RSA AND RETURN. OP.8231077. (2) NDINISA FIKILE WELLINGTON FW ID NO 5001105800083. (3) DISTRICT: BELLVILLE. POSTAL ADDRESS: 15765 ZANDILE STREET, BLOEKOMBOS, KRAAIFONTEIN, 7570. (4) A/A (AOWC7460128163), PERMIT NO. 1580800/1 FROM NDINISA FIKILE WELLINGTON FW (22 X PASSENGERS, DISTRICT: BELLVILLE). (5) 1 X 22 PASSENGERS. (6) THE CONVEYANCE OF PERSONS ON A PARTICULAR BUS ROUTE. (7) AUTHORITY: Permit No. 1580800/1 ROUTE 1 _____ FROM JOE GQABI INTERCHANGE PHILLIPI -AZ - BERMAN LEFT R300, VIA N1, PAARL, OFF-RAMP, ALONG THE N1 VIA DU TOITSKLOOF, WORCESTER, TOUWSRIVIER, ALTERNATIVE TO THIS SECTION TO THE ROUTE FROM THE N7. ROUTE 2 _____ ALONG THE N1, LEFT R44, VIA WELLINGTON, HERMON, GOUDA, THEN ALONG THE R46 VIA TULBAGH, WOLSELEY, CERES, LEFT THE N1 VIA TOUWSRIVER, CONTINUE ALONG THE N1 VIA LAINGSBURG, LEEU GAMKA, BEAUFORT WEST, THREE SISTERS, RICHMOND, HANOVER, COLSBERG, THEN ALONG THE BURGERSDORP / PHILIPPOLOS OFF-RAMP, RIGHT ALONG THE R58 VIA NORVALSPONT, VENTERSTAD, BURGERSDORP, ALIWAL NORTH, LEFT ALONG THE R392 VIA HERCHEL TO STERKSPRUIT. RETURN ALONG THE SAME ROUTE IN THE REVERSE DIRECTION SUBJECT CENTRE OF

CERES INCLUDING THE MAIN STREET THROUGH THE TOWN OTHER THAN POINT THAT MAY BE APPROVED BY THE CERES TOWN COUNCIL FROM TIME TO TIME. CONTINUE ALONG THE N1, LAINGSBURG, LEEU GAMKA, BEAUFORT WEST, RIGHT ALONG THE R61, VIA ABERDEEN, GRAAFF-REINET, CRADOCK, TARKASTAD, QUEENSTOWN, COFIMVABA, ENGCOBO, NTIBANJ, BAZIYA, TABASE, NEISE, THEN LEFT ALONG THE N2 TO UMTATA, RIGHT ALONG SUTHERLAND STREET, TO UMTATA BUS TERMINUS RETURN ALONG THE SAME ROUTE IN THE REVERSE DIRECTION. TIMETABLE: -----DEPART FROM PHILLIPI INTERCHANGE ON FRIDAYS 14H00: ARRIVE STERKSPRUIT SATURDAYS 08H00: DEPART STERKSPRUIT SUNDAYS 12H00: ARRIVE PHILLIPI INTERCHANGE MONDAYS 06H00: DEPART PHILLIPI INTERCHANG TUESDAY 14H00: ARRIVE STERKSPRUIT WEDNESDAYS 08H00: DEPART STERKSPRUIT THURSDAYS 11H00: ARRIVE PHILLIPI INTERCHANG FRIDAYS 05H00 ALSO AS AND WHEN REQUIRED TARIFFS: AS AGREED BETWEEN THE PARTIES ROUTE 3 _____ FROM JOE GQABI INTERCAHNGE PHILLIPI, AZ BERMAN STREET, LEFT R300 VIA N1, PAARL, TOUWSRIVIER, ARRIVE TO THIS SECTION OF THE ROUTE FROM THE N7, FOLLOW, WOLSELEY, CERES, LEFT THE N1, VIA TOUWSRIVER, SUBJECT THAT NO PASSENGERS MAY BE SET DOWN OR PICKED UP IN THE TOWN CENTRE OF CERES INCLUDING THE MAIN STREET THROUGH THE TOWN OTHER THAT POINTS THAT MAY BE APPROVED BY THE CERES TOWN COUNCIL FROM TIME TO TIME. CONTINUE ALONG THE N1, VIA LAINGSBURG, LEEU-GAMKA, BEAUFORT WEST, RIGHT ALONG THE R61 VIA ABERDEEN, GRAAFF-REINET, CRADOCK, THEN ALONG THE N10, LEFT R63 VIA BEDFORD, ADELAIDE, FORT BEAUFORT, ALICE, MIDDLEDRIFT, DIMBAZA LEFT R63 VIA BEDFORD, TO KING WILLIAMS TOWN RETURN ALONG THE SAME ROUTE IN REVERSE DIRECTION. TIME TABLE: _____ DEPART PHILLIPI INTERCHANGE FRIDAYS 17H00; ARRIVE KING WILLIAMS TOWN SATURDAYS 07H00; DEPART KING WILLAIMS TOWN SUNDAYS 15H00; ARRIVE PHILLIPI INTERCHANGE MONDAYS 05H00; DEPART PHILLIPI INTERCHANGE TUESDAYS 18H00; ARRIVE KING WILLIAMS TOWN WEDNESDY 08H00; DEPART KING WILLIAMS TOWN THURSDAYS 17H00; ARRIVE PHILLIPI INTERCHANGE FRIDAYS 07H00. ALSO AS AND WHEN REQUIRED. TARIFFS: AS AGREED BETWEEN THE PARTIES. FROM STOCK ROAD INTERCHANGE, PHILLIPI, AZ BERMAN LEFT R300, VIA N1, PAARL. WORCESTER, LAINGSBURG, R61, GRAAFF-REINETT, CRADOCK, TARKASTAD, QUEENSTOWN, COFIMVABA, RIGHT TO TSOMO, NGQAMAKWE, BUTTERWORTH TO IDUTYWA RETURN ALONG THE SAME ROUTE. TIME TABLE: _____ DEPART SUNDAY 14H00; ARRIVE MONDAY IDUTYWA 02H00; DEPART IDUTYWA TUESDAY 09H00;

ARRIVE PHILLIPI WEDNESDAY 05H00. ROUTE 4 FROM STOCK ROAD INTERCHANGE PHILLIPI A Z BERMAN LEFT R300, VIA N1 PAARL, OFF-RAMP, ALONG THE N1, VIA DU TOITSKLOOF, WORCESTER, TOUWSRIVER, LAINGSBURG, BEAUFORT WEST, PROCEED ALONG N1 TO THREE SISTERS, RICHMOND, HANOVER ROAD, TURN LEFT AND PROCEED TO MIDDLEBURG, TURN LEFT ALONG TO THE ROUTE STEYNSBERG, MOLTENO, DODRECHT, PROCEED TO INDWE, ELLIOT, MACLEAR, ТО MOUNT FLETCHER, TURN RIGHT PROCEED TO KATKOP, KHALANKOMO AND LOWER NXAXA AND RETURN ALONG THE SAME ROUTE. TIMETABLE: _____ DEPART : STOCK ROAD-FRIDAYS 18H00 LOWER NXAXA-08H00 ARRIVE : LOWER NXAXA-SUNDAYS 15H00 DEPART : ARRIVE : STOCK ROAD-05H00 ADDITIONAL AUTHORITY -------ROUTE 5 _____ FROM JOE GOABI INTERCHANGE PHILLIPI-AZ BERMAN, LEFT R300, VIA SOMERSET WEST. CALEDON, SWELLENDAM, RIVERSDAL, GEORGE, KNYSNA, HUMANSDORP, PORT ELIZABETH, GRAHAMSTOWN, PEDDIE LEFT R63, VIA BEDFORD, TO KINGS WILLIAMS TOWN AND RETURN. TIMETABLE: _____ DEPART: JOE GOABI INTERCHANGE FRIDAY'S 16H00 ARRIVE: KING WILLIAMS TOWN SATURDAY'S 8H00 EDEPART: KING WILLIAMS TOWN SUNDAY'S 15H00 OP.8231640. (2) MADOLO N S ID NO 7708160574084. (3) DISTRICT: BELLVILLE. POSTAL ADDRESS: 19851 KHWEBABA STREET, BLOEKOMBOS, KRAAIFONTEIN, 7535. (4) NEW APPLICATION. (5) 1 X 14 PASSENGERS. (6) THE CONVEYANCE OF OTHER. (7) AUTHORITY: CHARTER SERVICE _____ FROM PICK UP POINTS WITHIN THE RADIUS OF 30KM FROM THE PLACE OF BUSINESS WHICH IS SITUATED AT 19851 KHWABABA STREET, BLOEKOMBOS, KRAAIFONTEIN TO POINTS WITHIN THE R.S.A AND RETURN. OP.8232345. (2) MATSHIKIZA NOKAMANDA LUCIA NL ID NO 6505150932087. (3) DISTRICT: GEORGE. POSTAL ADDRESS: PO BOX 3680, GEORGE INDUSTRIA, GEORGE, 6530. (4) ADDITIONAL AUTHORITY, PERMIT NO. 1764411/1 FROM MATSHIKIZA NOKAMANDA LUCIA NL (14 X PASSENGERS, DISTRICT: GEORGE). (5) 1 X 14 PASSENGERS. (6) THE CONVEYANCE OF TAXI PASSENGERS. (7) AUTHORITY: Permit No. 1764411/1 880 THEMBALETHU - GEORGE _____ VANAF PUNTE GELEE BINNE DIE WOONGEBIED VAN THEMBALETHU, LANGS SANDKRAALWEG. LINKS IN NGAKANISTRAAT, REGS IN SANDKRAALWEG, LINKS NA NUWE GEBIED SONDER STRAATNAME, LINKS IN SANDKRAALWEG, IN ALBERTSTRAAT, REGS IN CRADOCKSTRAAT, REGS IN TAXI STAANPLEK TE CRADOCKSTRAAT GEORGE EN TERUG OOR DIESELFDE ROETE

OP VOORWAARDE DAT GEEN PASSASIERS LANGS SANDKRAALWEG OPGETEL WORD NIE. ABOVE ROUTES ARE SUBJECT TO THE FOLLOWING CONDITIONS: A. THAT NO PASSENGERS ARE PICKED UP AT ANY OTHER TAXI RANK. B. THE VEHICLE MUST BE REGISTERED IN THE NAME OF HE LICENCE HOLDER. C. THE HOLDER OF THIS LICENCE IS PROHIBITED FROM ENTERING INTO ANY AGREEMENT WHEREBY ANOTHER PARTY IS PERMITTED TO UNDERTAKE ROAD TRANSPORTATION FOR OWN GAIN UNDER AUTHORITY OF THIS LICENCE. D. THE COMPLETE ROUTE MUST BE TRAVERSED AND NOT ONLY A PORTION OF IT. E. THE AUTHORITY IS REVIEWABLE AT ANY TIME. ADDITIONAL AUTHORITY ------752-THEMBALETHU - GEORGE _____ FROM SANDKRAAL ROAD THEMBALETHU INTO SANKRAAL ROAD, LEFT INTO N2, LEFT AT CROSSING TO PICK 'N PAY THEN TO CHECKERS COURTNAY STREET FORWARD TILL FRIENDLY GROCER, RIGHT INTO WELLINGTON STREET TILL PALLOT DENNE OORD AND RETURN INTO COURTNAY STREET, RIGHT INTO YORK STREET, LEFT AT THE COURT THEN TO DROP OFF AT GAME RETURN TO YORK STREET, RIGHT INTO VICTORIA STREET, LEFT INTO CRADOCK STREET TO GEORGE TAXI RANK GEORGE AND RETURN ALONG THE SAME ROUTE. 188-GEORGE - OUDTSHOORN _____ FROM CRADOCK STREET TAXI RANK, LEFT INTO CRADOCK STREET, RIGHT INTO MARKET STREET, RIGHT INTO YORK STREET, LEFT INTO LANGENHOVEN ROAD MOVE PASS OUTENIKWA PASS, LEFT TO OUDTSHOORN FROM LANGENHOVEN ROAD, RIGHT INTO HOOG STREET, RIGHT INTO VOORTREKKER ROAD, LEFT INTO ADDERLEY STREET TILL TAXI RANK AND RETURN. 189-GEORGE - MOSSELBAAI _____ FROM TAXI RANK IN CRADOCK STREET, LEFT INTO CRADOCK STREET, RIGHT IN MARK STREET, LEFT INTO YORK STREET, RIGHT INTO N2, LEFT INTO LINKS ROAD, RIGHT INTO LOUIS FOURIE ROAD, LEFT INTO GEORGE ROAD, RIGHT INTO KERK STREET, LEFT INTO MARSH STREET, RIGHT INTO ZIETSMAN STEER TO TAXI RANK AND RETURN. 190-GEORGE - BEAUFORT WEST _____ FROM CRADOCK TAXI RANK, LEFT INTO CRADOCK STREET, RIGHT INTO MARK STREET, RIGHT INTO YORK STREET, LEFT INTO LANGENHOVEN ROAD MOVE PASS OUTENIKWA PASS, LEFT TO OUDTSHOORN FROM LANGENHOVEN ROAD, RIGHT INTO BARON VAN RHEEDE STREET TO ROBOT STRAIGHT TO R62, RIGHT INTO N1 MOVE INTO DONKIN STREET TO TAXI RANK IN DONKIN STREET AND RETURN. 191-GEORGE - LADISMITH _____ FROM CRADOCK STREET GEORGE, JOIN WILLINGTON STREET, TURN LEFT TO HIBERNIA STREET, STRAIGHT TO R62 TO LANGHOVEN STREET AND RETURN RIGHT TO HIGH STREET AND TURN RIGHT AGAIN TO REGION STREET TO TAXI RANK AT OUDTSHOORN, JOIN R62 TO CALITZDORP TO RUITERS PADKAFEE IN ZOAR TO TAXI RANK IN KING STREET LADISMITH AND RETURN. M4-GEORGE - GRAAFF-REINETT

FROM THEMBALETHU TAXI RANK, RIGHT INTO SANDKRAAL ROAD, CROSS TO ALBERT STREET, RIGHT INTO YORK STREET, LEFT INTO LANGENHOVEN ROAD CROSS TO N9 -UNIONDALE, VIA WILLOWMORE, VIA ABERDEEN, GRAAFF-REINET AND RETURN. M5-GEORGE - WHITTLESEA _____ FROM THEMBALETHU, RIGHT INTO SANDKRAAL ROAD, RIGHT AT N2 VIA KNYSNA, VIA PLETTENBERG BAY, VIA HUMANSDORP, VIA JEFFREYS BAY VIA PORT ELIZABETH VIA GRAHAMSTOWN VIA FORT BEAUFORT, VIA SEAMORE TO WHITTLESEA TAXI RANK AND RETURN. M2-GEORGE - OUEENSTOWN _____ FROM THEMBALETHU TAXI RANK, RIGHT INTO SANDKRAAL ROAD CROSS TO ALBERT STREET, RIGHT INTO YORK STREET, LEFT INTO LANGENHOVEN ROAD CROSS TO N9 -UNIONDALE, WILLOWMORE, ABERDEEN, GRAAFF-REINET, MIDDLEBURG, RIGHT AT N10 ТО CRADOCK TO R61 TO QUEENSTOWN AND RETURN. M3-GEORGE - PORT ELIZABETH _____ FROM THEMBALETHU, RIGHT INTO SANDKRAAL ROAD, RIGHT AT N2 VIA KNYSNA, VIA PLETTENBERG BAY, VIA HUMANDORPS, VIA JEFFREYS BAY, VIA UITENHAGE ROAD TO NBEKISH ROAD TO STRUANDALE ROAD TO DEK ROAD AND TO NJOLI AT PORT ELIZABETH AND RETURN. N61-GEORGE - UMTATA _____ FROM THEMBALETHU TAXI RANK TO SANDKRAAL ROAD, ONTO N2, VIA KNYSNA, VIA PLETTENBERG BAY, VIA HUMANSDORP, VIA PORT ELIZABETH, VIA GRAHAMSTOWN, VIA KING WILLIAMS TOWN, VIA KOMGA, VIA BUTTERWORTH TO UMTATA TAXI RANK AND RETURN VIA THE SAME ROUTE. GEORGE TO ELLIOTDALE _____ FROM THEMBALETHU TAXI RANK, TO SANDKRAAL ROAD, ONTO THE N2 VIA KNYSNA, VIA PLETTENBERGBAY, VIA HUMANSDORP, VIA PORT ELIZABETH, VIA GRAHAMSTOWN, VIA KINGWILLIAMSTOWN, VIA KOMGA, VIA BUTTERWORTH, VIA VIEGSVILLE, VIA UMOANDULI TO ELLIOTDALE TAXI RANK. GEORGE TO EAST LONDON FROM THEMBALETHU TAXI RANK, TO SANDKRAAL ROAD, ONTO N2 VIA KNYSNA, VIA PLETTENBERGBAY, VIA HUMANSDORP, VIA PORT ALFRED PROCEED TO EAST LONDON ENTER BUFFALO STREET TURN LEFT TO EMTHINI TAXI RANK IN EAST LONDON AND RETURN BACK VIA THE SAME ROUTE. GEORGE TO LADY FRERE _____ FROM THEMBALETHU TAXI RANK, TO SANDKRAAL ENTER ALBERT STREET TURN LEFT TNTO YORK STREET VIA UNIONDALE, VIA WILLOMORE, VIA ABERDEEN, VIA GRAAF REINET, VIA MIDDLEBERG, VIA CRADOCK, VIA TARKASTAD, VIA WUEENSTOWN TO LADY FRERE TAXI RANK AND RETURN BACK VIA THE SAME ROUTE. GEORGE TO DURBAN _____ FROM THEMBALETHU TAXI RANK VIA N2 VIA KNYSNA VIA PLETTENBERGBAY VIA HUMANSDORP VIA PORT ELIZABETH VIA GRAHAMSTOWN VIA PEDDIE VIA KING WILLIAMSTOWN VIA KOMGA VIA BUTTERWORTH VIA IDUTYA VIA UMTATA VIA QUMBU VTA MOUNT FRERE VIA MOUNT AYILIFF VIA KOKSTAD VIA HARDEN VIA PORT SHEPSTONE

No. 35418 37

PROCEED TO SWINTINR STREET TAXI RANK TO WALMER HOSTEL DROP OFF AND PICK UΡ AND RETURN BACK VIA THE SAME ROUTE. GEORGE TO JOHANNESBURG _____ FROM THEMBALETHU TAXI RANK VIA OUDSHOORN VIA BEAUFORT WEST VIA COLESBERG VIA KOKSTAD VIA GRASMEER PROCEED TO THE CORNER OF WANDERONS STREET AND CORNER OF NORTH STREET TAXI RANK IN JOHANNESBURG DROP OFF AND POCK UP AT TAXI RANK RETURN VIA SAME ROUTE. OP.8233604. (2) TOD TRADE 10 CC T/A GRABA CAB ID NO 200103694623. (3) DISTRICT: BOCHUM. POSTAL ADDRESS: 106 PENTZ DRIVE, FLAMINGO VLEI, TABLE VIEW, 7441. (4) NEW APPLICATION. (5) 1 X 4 PASSENGERS. (6) THE CONVEYANCE OF OTHER. (7) AUTHORITY: METERED TAXI SERVICE ------FROM POINTS SITUATD WITHIN THE BLAAUWBERG ADMINISTRATIVE AREA TO POINTS WITHIN A RADIUS OF 50KM AND RETURN. OP.8234215. (2) PETROS ERNEST PHINDILE EP ID NO 6602165590081. (3) DISTRICT: KNYSNA. POSTAL ADDRESS: P O BOX 574, KNYSNA, 6570. (4) NEW APPLICATION. (5) 1 X 14 PASSENGERS. (6) THE CONVEYANCE OF TAXI PASSENGERS. (7) AUTHORITY: 996.KNYSNA - HORNLEE _____ VANAF TAXI STAANPLEK IN NELSONSTRAAT KNYSNA, REGS IN ST.GEORGESSTRAAT, LINKS IN MARKETSTRAAT, REGS IN HOOFSTRAAT, WAT AANSLUIT MET N2, REGS MET AFRIT NA HORNLEE, LINKS IN SUNRIDGESTRAAT, LINKS IN DAVIDSONSTRAAT HORNLEE EN TERUG OOR DIESELFDE ROETE. 997.KNYSNA - NEKKIES _____ _____ VANAF TAXI STAANPLEK IN NELSONSTRAAT KNYSNA, REGS IN ST GEORGESSTRAAT, LINKS IN MARKETSTRAAT, REGS IN HOOFSTRAAT, WAT AANSLUIT MET N2, LINKS MET N2, LINKS MET AFRIT NA NEKKIES, LINKS IN UNIONWEG, TOT BY AFLAAI PUNT IN NEKKIES EN TERUG OOR DIESELFDE ROETE. OP.8235081. (2) FUDUKILE ZIXELILE CLIFFORD ZC ID NO 6601205831083. (3) DISTRICT: WYNBERG. POSTAL ADDRESS: 1770 KWEPILE STREET, BROWNS FARM, PHILIPPI, 7785. (4) ADDITIONAL AUTHORITY, PERMIT NO. 1717959/2 FROM FUDUKILE ZIXELILE CLIFFORD ZC (15 X PASSENGERS, DISTRICT: WYNBERG). (5) 1 X 15 PASSENGERS. (6) THE CONVEYANCE OF TAXI PASSENGERS. (7) AUTHORITY: Permit No. 1717959/2 14 - NYANGA - KILLARNEY _____ FROM TAXI RANK AT NYANGA, RIGHT INTO EMMS DRIVE, RIGHT INTO SITHANDATU STREET, LEFT INTO NTLANGANO STREET, INTO BORCHARDS QUARRY ROAD, LEFT ONTO N2, RIGHT INTO VANGUARD DRIVE, LEFT AT OFF-RAMP TO BOSMANSDAM ROAD, PROCEED ALONG BOSMANSDAM ROAD, RIGHT INTO MONTAGU DRIVE, RIGHT AT KOEBERG ROAD, LEFT INTO BLAAUWBERG ROAD, RIGHT INTO MARINE DRIVE TO BLUE PETER HOTEL BLAAUWBERG, PROCEED ALONG MARINE DRIVE TO MELKBOSSTRAND, PROCEED OVER THE R27, WEST COAST ROAD TO N7, ALONG N7 TO POTSDAM ROAD, RIGHT INTO POTSDAM ROAD, ALONG POTSDAM ROAD TO TAXI RANK AT KILLARNEY AND RETURN ALONG THE SAME ROUTE. 17.NYANGA - CAPE TOWN

FROM TAXI RANK IN NYANGA, RIGHT INTO EMMS DRIVE, RIGHT INTO SITHANDATHU STREET, LEFT INTO NTANGANISO STREET, RIGHT INTO NY108, INTO KLIPFONTEIN ROAD, ALONG KLIPFONTEIN ROAD WHICH BECOMES DURBAN ROAD MOWBRAY, INTO ST PETERS ROAD, RIGHT INTO MAIN ROAD MOWBRAY, ALONG MAIN ROAD WHICH BECOMES VICTORIA ROAD, VICTORIA ROAD BECOMES SIR LOWRY ROAD, ALONG SIR LOWRY ROAD, RIGHT INTO OSWALD PIROW STREET, LEFT INTO TOP DECK CAPE TOWN RAILWAY STATION CAPE TOWN AND RETURN ALONG THE SAME ROUTE. ABOVE ROUTES ARE SUBJECT TO THE FOLLOWING CONDITIONS: _____ A.THAT NO PASSENGERS ARE PICKED UP AT ANY OTHER TAXI RANK. B.THE VEHICLE MUST BE REGISTERED IN THE NAME OF THE LICENCE HOLDER. C.THE HOLDER OF THIS LICENCE IS PROHIBITED FROM ENTERING INTO ANY AGREEMENT WHEREBY ANOTHER PARTY IS PERMITTED TO UNDERTAKE ROAD TRANSPORTATION FOR OWN GAIN UNDER AUTHORITY OF THIS LICENCE. D.THE COMPLETE ROUTE MUST BE TRAVERSED AND NOT ONLY A PORTION OF IT. E.THE AUTHORITY IS REVIEWABLE AT ANY TIME. SUBJECT TO THE CITY'S CONDITIONS:--------F. THE AUTHORISED VEHICLE WHILST IN A PUBLIC TRANSPORT FACILITY, INCLUDING Α HOLDING AREA THAT IS PROVIDED FOR IT BY THE CITY OF CAPE TOWN, IS OPERATED IN ACCORDANCE WITH ANY MANAGEMENT PROCEDURES, AND/OR REGULATIONS THAT THE CITY HAS PUT IN PLACE AT THAT FACILITY. G. THE LICENCE HOLDER REMAINING A REGISTERED MEMBER OF THE TAXI ASSOCIATION OF WHICH HE OR SHE WAS A MEMBER AT THE DATE OF APPLICATION FOR THIS LICENCE.IN THE EVENT OF THE APPLICANT LEAVING HIS/HER TAXI ASSOCIATION OF WHICH HE/SHE WAS A MEMBER AT THE TIME OF GRANTING OF THIS OPERATING LICENCE THE APPLICANT SHALL FOREFEIT HIS/HER OPERATING LICENCE. ADDITIONAL AUTHORITY _____ 608-NYANGA - MOWBRAY _____ FROM TAXI RANK AT NYANGA, RIGHT INTO EMMS DRIVE, RIGHT INTO TERMINUS ROAD. LEFT INTO NTLANGAMISO STREET, LEFT INTO NY5, RIGHT INTO NY6, LEFT INTO NY108, INTO KLIPFONTEIN ROAD, ALONG KLIPFONTEIN ROAD WHICH BECOMES DURBAN ROAD, INTO PETERS ROAD, RIGHT INTO MAIN ROAD, ALONG MAIN ROAD WHICH BECOMES VICTORIA ROAD ALONG VICTORIA ROAD WHICH BECOMES SIR LOWRY ROAD TO DROP-OFF OPPOSITE GOOD HOPE CENTRE CAPE TOWN AND RETURN ALONG THE SAME ROUTE. 16-NYANGA - MOWBRAY _____ FROM TAXI RANK AT NYANGA, RIGHT INTO EMMS DRIVE, LEFT INTO TERMINUS ROAD, RIGHT INTO NY78, LEFT INTO NY5, RIGHT INTO NY6, LEFT INTO NY108, INTO KLIPFONTEIN ROAD WHICH BECOMES DURBAN ROAD TO TAXI RANK AT THE EASTERN SIDE OF MOWBRAY RAILWAY STATION MOWBRAY AND RETURN ALONG THE SAME ROUTE. 15-NYANGA - ATHLONE _____ FROM TAXI RANK AT NYANGA, RIGHT INTO EMMS DRIVE, LEFT INTO TERMINUS ROAD, RIGHT INTO NY78, LEFT INTO NY5, RIGHT INTO NY6, LEFT INTO NY108, INTO KLIPFONTEIN ROAD, LEFT INTO OLD KLIPFONTEIN ROAD TO TAXI RANK AT ATHLONE

RAILWAY STATION ATHLONE AND RETURN ALONG THE SAME ROUTE.

A53-NYANGA - UMTATA ------FROM THE TAXI RANK IN NYANGA, INTO SITHANDDATU DRIVE, LEFT INTO ZWELITSHA DRIVE, LEFT INTO MILLER ROAD, RIGHT INTO OWEN ROAD, RIGHT INTO KLIPFONTEIN ROAD, LEFT INTO QUARRY ROAD, RIGHT INTO SETTLERS WAY (N2), LEFT ONTO R300, RIGHT ONTO N1, ALONG N1 TO BEAUFORT WEST, RIGHT ONTO R61, ALONG R61 TO ABERDEEN, LEFT ONTO R57 TO GRAAF-REINET, RIGHT ONTO R61 TO TAXI RANK IN UMTATA AND RETURN ALONG THE SAME ROUTE. A54-NYANGA - TELLE BRIDGE ------FROM THE TAXI RANK IN NYANGA, INTO SITHANDDATU DRIVE, LEFT INTO ZWELITSHA DRIVE, LEFT INTO MILLER ROAD, RIGHT INTO OWEN ROAD, RIGHT INTO KLIPFONTEIN ROAD, LEFT INTO QUARRY ROAD, RIGHT INTO SETTLERS WAY (N2), LEFT ONTO R300, RIGHT ONTO N1, ALONG N1 TO COLESBERG, RIGHT ONTO R58 TO LADY GREY, RIGHT ONTO R393 TO STERKSPRUIT ONTO PALMIET AT TELLE BRIDGE AND RETURN ALONG THE SAME ROUTE. A55-NYANGA - KING WILLIAMSTOWN _____ FROM THE TAXI RANK IN NYANGA, INTO SITHANDDATU DRIVE, LEFT INTO ZWELITSHA DRIVE, LEFT INTO MILLER ROAD, RIGHT INTO OWEN ROAD, RIGHT INTO KLIPFONTEIN ROAD, LEFT INTO QUARRY ROAD, RIGHT INTO SETTLERS WAY (N2), LEFT ONTO R300, RIGHT ONTO N1, ALONG N1 TO BEAUFORT WEST, RIGHT ONTO R61, ALONG R61 TO ABERDEEN, LEFT ONTO R57 TO GRAAF-REINET, RIGHT ONTO R63 TO KEISKAMMAHOEK, PROCEED ALONG R352 TO TANDALA, LEFT ONTO N2 TO KING WILLIAMS TOWN, RIGHT INTO WELLINGTON STREET TO TAXI RANK IN KING WILLIAMS TOWN AND RETURN ALONG THE SAME ROUTE. A56-NYANGA - EAST LONDON _____ FROM THE TAXI RANK IN NYANGA, INTO SITHANDDATU DRIVE, LEFT INTO ZWELITSHA DRIVE, LEFT INTO MILLER ROAD, RIGHT INTO OWEN ROAD, RIGHT INTO KLIPFONTEIN ROAD, LEFT INTO QUARRY ROAD, RIGHT INTO SETTLERS WAY (N2), ALONG N2 TO EAST LONDON AND RETURN ALONG THE SAME ROUTE. OP.8235389. (2) NOR ABDIRASHID BARKADLE AB ID NO 6401016591186. (3) DISTRICT: CAPE TOWN. POSTAL ADDRESS: 15 FENTON ROAD, SALT RIVER, SALT RIVER, 7925. (4) INCREASE OF TARIFFS, PERMIT NO. 1792265/2 FROM NOR ABDIRASHID BARKADLE AB (4 X PASSENGERS, DISTRICT: CAPE TOWN). (5) 1 X 4 PASSENGERS. (6) THE CONVEYANCE OF TAXI PASSENGERS. (7) AUTHORITY: Permit No. 1792265/2 METERED TAXI PASSENGERS WITH PICK UP RADIUS OF 30 KM FROM PLACE OF BUSSINESS SITUATED AT 15 FENTON RD SALT RIVER POINTS WITHIN A RADIUS OF 200 KM AND RETURN, ANNEXURE 1 CONVEYANCE OF METERED TAXI PASSENGERS: THE FOLLOWING CONDITIONS ARE IMPOSED ON THE OPERATING LICENCE IN TERMS OF SECTION 57(5) OF THE NATIONAL LAND TRANSPORT ACT (ACT NO.5 OF 2009):

THAT NO PASSENGERS ARE PICKED UP AT ANY MUNICIPAL RANK EXCEPT FOR THE RANK SPECIFIED IN THE OPERATING LICENCE; THAT NO PASSENGERS ARE PICKED UP AT ANY OTHER MUNICIPAL RANK OTHER THAN THOSE SPECIFIED ON THIS OPERATING LICENCE; THE HOLDER OF THIS LICENCE IS PROHIBITED FROM ENTERING INTO ANY AGREEMENT WHEREBY ANOTHER PARTY IS PERMITTED TO UNDERTAKE ROAD TRANSPORTATION FOR OWN GAIN UNDER AUTHORITY OF THIS LICENCE; THE AUTHORITY IS REVIEWABLE AT ANY TIME; THE FARE SHALL BE CALCULATED FROM THE TIME THE PASSENGERS ENTERS THE TAXT. NO CHARGE SHALL BE MADE FROM THE PASSENGER'S DESTINATION BACK TO THE RANK OR DEPOT; THE SCALE OF CHARGES SHALL BE DISPLAYED ON BOTH BACK DOORS OF THE VEHICLE; THERE MUST AT ALL TIMES BE A SEALED METER IN THE VEHICLE; REGARDLESS OF THE NUMBER OF PASSENGERS CARRIED, THE FARE AS DETERMINED BY THE METER WILL BE APPLIED; ANY PARTICULAR JOURNEY MAY BE OPERATED AT A FARE NOT DETERMINED BY THE METER IF THE FARE FOR THAT JOURNEY HAS BEEN AGREED UPON BEFORE THE JOURNEY BEGINS, BUT THE METER MUST BE KEPT RUNNING FOR THE INFORMATION OF PASSENGERS; THAT THE SERVICE AUTHORIZED BY THE OPERATING LICENCE IS PROVIDED WITH A VEHICLE THAT IS AT ALL TIMES COMPLIANT WITH THE CONDITIONS OF THE NATIONAL ROAD TRAFFIC ACT (93 OF 1996) AND THE NATIONAL LAND TRANSPORT ACT (ACT 5 OF 2009);THAT THE SERVICE AUTHORIZED BY THE OPERATING LICENCES IS AT ALL TIMES PROVIDED IN A MANNER THAT IS SAFE FOR PASSENGERS AND THAT PASSENGERS ARE AT ALL TIMES TREATED WITH RESPECT AND DIGNITY; THAT THE OPERATING LICENCE ONLY BE USED IN RESPECT OF THE VEHICLE SPECIFIED THEREIN; THE OPERATOR MUST ENSURE THAT THE DRIVER OF THE VEHICLE SPECIFIED IN THE OPERATING LICENCE IS PROPERLY LICENCED AND HOLDS THE REQUIRED PROFESSIONAL DRIVING PERMIT (PRDP); IF THE OPERATING LICENCE SPECIFIES AN AREA FOR PICKING UP PASSENGERS SUCH Α VEHICLE MAY: LEAVE THE AREA OR ZONE DESCRIBED IN THE OPERATING LICENCE IF, ON THE RETURN JOURNEY, IT IS TO CARRY THE SAME PASSENGERS THAT IT CARRIES ON THE OUTWARD JOURNEY OR IF THE VEHICLE IS TO RETURN TO THAT AREA EMPTY; AND PICK UP PASSENGERS OUTSIDE THAT AREA OR ZONE IF THE FARE IS PRE-BOOKED AND THE PASSENGERS WILL RETURN TO SUCH AREA; A DUPLICATE ORIGINAL OPERATING LICENCE MARKED "FOR THE FILE" HAS BEEN ISSUED FOR THE SAME VEHICLE. THE SERIAL NUMBER OF THIS FACE VALUE DOCUMENT IS 3429110 THIS DUPLICATE DOCUMENT MUST BE KEPT IN A SAFE PLACE BY THE OPERATOR (NOT IN THE VEHICLE) AND CANNOT BE USED TO PROVIDE ANY FORM OF PUBLIC TRANSPORT SERVICE;

WHERE THE ORIGINAL OPERATING LICENCE "MARKED FOR THE VEHICLE" IS LOST OR DAMAGED, THE HOLDER MUST IMMEDIATELY APPLY FOR A DUPLICATE OPERATING LICENCE. THE DUPLICATE ORIGINAL OPERATING LICENCE MARKED "FOR THE FILE" MAY HOWEVER BE USED BY THE OPERATOR DURING COURT CASES TO SHOW THAT THE VEHICLE IS LINKED TO A VALID OPERATING LICENCE; WHERE THE DUPLICATE ORIGINAL OPERATING LICENCE MARKED "FOR THE FILE" IS USED TO PROVIDE A PUBLIC TRANSPORT SERVICE WITH A VEHICLE NOT SPECIFIED THEREIN (DIFFERENT REGISTRATION, CHASSIS OR ENGINE NUMBER), THE OPERATING LICENCE WILL BE SUMMARILY WITHDRAWN USING THE PROVISIONS OF SECTION 79 OF THE NATIONAL LAND TRANSPORT ACT (ACT NO.5 OF 2009). IN SUCH CASES, THE OPERATOR WILL HAVE TO SURRENDER BOTH ORIGINAL OPERATING LICENCES AS WELL AS DISTINGUISHING MARKS RELATING TO THE SERVICE. THE FOLLOWING PRESCRIBED TARIFFS AS APPROVED BY THE WESTERN CAPE PROVINCIAL REGULATORY ENTITY MUST BE STRICTLY ADHERED TO BY THE HOLDER OF THIS OPERATING LICENCE: START (FLAG FALL) - R2,00 FOR EACH KILOMETRE...R10, 00 WAITING TIME: FOR EVERY HOUR WAITING TIME R48,00 (ONLY TO BE CHARGED WHEN THE HIRER REQUEST THE TAXI TO WAIT) LUGGAGE: FOR THE FIRST 25 KILOGRAMS NO CHARGE EVERY EXTRA 25 KILOGRAMS OR PART THEREOF 30C TARIFF INCREASE _____ FLAG FALL: R5.00 DISTANCE RATE: R13.00 WAITING TIME: R60.00 OP.8235671. (2) ELJOSA TRAVEL & TOURS ID NO 199402675423. (3) DISTRICT: CAPE TOWN. POSTAL ADDRESS: P O BOX 1256, BRACKENFELL, 7561. (4) ADDITIONAL AUTHORITY, PERMIT NO. 1796568/0 FROM ELJOSA TRAVEL & TOURS (79 X PASSENGERS, DISTRICT: CAPE TOWN). (5) 1 X 79 PASSENGERS. (6) THE CONVEYANCE OF OTHER. (7) AUTHORITY: Permit No. 1796568/0 SCHOLAR TRANSPORT FROM PLACE OF RESIDENCE SITUATED IN A RADIUS OF 20 KILOMETER FROM PLACE OF BUSINESS SITUATED AT 14 VIBEN STREET, BRACKENFELL, (PLATTEKLOOF, WELGEMOED, BELLVILLE, DURBANVILLE, SONSTRAAL AND BRACKENFELL) TO RHENISH GIRLS HIGH SCHOOL, BLOEMHOF GIRLS HIGH SCHOOL , PAARL ROOS GIMNASIUM IN STELLENBOSCH AND RETURN AND PAARL GIRLS HIGH, PAARL BOYS, LA ROCHELLE, PAARL GYMNASIUM PRIMARY , PAARL GYMNASIUM HIGH AND RETURN. TIMETABLE PICK UP 06H25 - 07H00 PICK UP AFTERNOON 14H15 - 14H45 RHENISH GIRLS HIGH SCHOOL, BLOEMHOF GIRLS HIGH SCHOOL, PAUL ROOS GYMNASIUM IN STELLENBOSCH PICK UP LATE AFTERNOON 16H45 - 15H45 PAARL GIRLS HIGH, PAARL BAYS HIGH, LA ROCHELLE, PAARL GYMNASIUM PRIMARY AND PAARL GYMNASIUM HIGH DROP OFF EARLY AFTERNOON 14H50 - 15H45 PLATTERKLOOF, WELGEMOED, BELLVILLE, DURBANVILLE, SONSTRAAL AND BRACKENFELL DROP OFF LATE AFTERNOON 17H45 - 18H30

PLATTRKLOOF, WELGEMOED, BELLVILLE, DURBANVILLE, SONSTRAAL AND BRACKENFELL SUBJECT TO THE FOLLOWING CONDITIONS:. SUBJECT TO THE FOLLOWING CONDITIONS: A) NO OTHER RANKS OR BUS TERMINALS TO BE VISITED. B) THE PASSENGERS MUST BE PROTECTED BY A VALID PASSENGERS LIABILILTY INSURANCE. C) THE VEHICLE MUST BE REGISTERED IN THE NAME OF THE LICENCE HOLDER. D) THE HOLDER OF THIS LICENCE IS PROHOBITED FROM ENTERING INTO ANY AGREEMENT WHEREBY ANOTHER PARTY IS PERMITTED TO UNDERTAKE ROAD TRANSPORTATION FOR OWN GAIN UNDER AUTHORITY OF THIS LICENCE. E) THE AUTHORITY IS REVIEWABLE AT ANY TIME. SUBJECT TO THE FOLLOWING LOCAL AUTHORITY REQUIREMENTS A) THAT THE OPERATING LICENCE IS BROUGHT INTO USE WITHIN 180 DAYS OR ADVANCE GOOD REASONS FOR NOT HAVING COMMENCED OPERATIONS WITHIN THAT PERIOD (NLTTA SECTION 81). B) THAT THE CITY IS NOT HELD LIABLE IF THE OPERATING LICENCE IS WITHDRAWN IN LINE WITH THE RESTRUCTRING AND TRANSFORMATION OF PUBLIC TRANSPORT. C) THE VEHICLES SHOULD BE MARKED 'CONVEYANCE OF LEARNERS'. CHARTER SERVICE ------FROM PICK UP POINTS WITHIN THE WESTERN CAPE TO ANY POINTS WITHIN THE R.S.A AND BACK TO PICK UP POINT. OP.8235709. (2) ADAMSON MOGAMAT AMIEN MA ID NO 5101095095080. (3) DISTRICT: CAPE TOWN. POSTAL ADDRESS: NO 20 GROENAIL WALK, HANOVER PARK, HANOVER PARK, 7764. (4) INCREASE OF TARIFFS, PERMIT NO. 1798541/0 FROM ADAMSON MOGAMAT AMIEN MA (4 X PASSENGERS, DISTRICT: CAPE TOWN). (5) 1 X 4 PASSENGERS. (6) THE CONVEYANCE OF OTHER. (7) AUTHORITY: Permit No. 1798541/0 METERED TAXI PASSENGERS:-_____ WITH PICK UP RADIUS OF 5KM FROM PLACE OF BUSINESS SITUATED AT 2 VILA EGRAMONT KEI, APPLE GROVE, SEA POINT TO POINTS WITHIN A RADIUS OF 35KM AND RETURN. START (FLAG FALL)R2,00 FOR EACH KILOMETERR10, 00 WAITING TIME: FOR EVERY HOUR WAITING TIMER48,00 (ONLY TO BE CHARGED WHEN THE HIRER REQUEST THE TAXI TO WAIT) LUGGAGE: FOR THE FIRST 25 KILOGRAMS.....NO CHARGE EVERY EXTRA 25 KILOGRAMS OR PART THEREOF......30C THE FOLLOWING CONDITIONS MUST BE IMPOSED ON ALL METERED TAXI OPERATING LICENCES IN TERMS OF SECTION 57(5) OF THE NLTA: _____ (A) THAT NO PASSENGERS ARE PICKED UP AT ANY MUNICIPAL RANK EXCEPT FOR THE RANK(S) SPECIFIED ON THE OPERATING LICENSE. (B) THE HOLDER OF THIS LICENCE IS PROHIBITED FROM ENTERING INTO ANY AGREEMENT WHEREBY ANOTHER PARTY IS PERMITTED TO UNDERTAKE ROAD TRANSPORTATION FOR OWN GAIN UNDER AUTHORITY OF THIS LICENCE. (C) THE AUTHORITY IS REVIEWABLE AT ANY TIME. (D) THE FARE SHALL BE CALCULATED FROM THE TIME THE PASSENGERS ENTERS THE TAXI. NO CHARGE SHALL BE MADE FROM THE PASSENGER'S DESTINATION BACK TO THE OR DEPOT. (E) THE SCALE OF CHARGES SHALL BE DISPLAYED ON BOTH BACK DOORS OF THE VEHICLE. THERE MUST AT ALL TIMES BE A SEALED METER IN THE VEHICLE

(F) REGARDLESS OF THE NUMBER OF PASSENGERS CARRIED, THE FARE AS DETERMINED

BY THE METER WILL BE APPLIED.

(G) ANY PARTICULAR JOURNEY MAY BE OPERATED AT A FARE NOT DETERMINED BY THE METER IF THE FARE FOR THAT JOURNEY HAS BEEN AGREED UPON BEFORE THE JOURNEY BEGINS, BUT THE METER MUST BE KEPT RUNNING FOR THE INFORMATION OF PASSENGERS. (H) THAT THE SERVICE AUTHORIZED BY THE OPERATING LICENCE IS PROVIDED ON A DAILY BASIS. WHERE THE VEHICLE IN INOPERATIVE FOR A PERIOD OF MORE THAN AWEEK, THE ONUS IS ON THE OPERATOR TO INFORM THE REGULATORY ENTITY AND THE OFFICE OF THE PROVINCIAL TRANSPORT REGISTRAR OF SUCH INACTIVITY. (I) THAT THE SERVICE AUTHORIZED BY THE OPERATING LICENCE IS PROVIDED WITH Α VEHICLE THAT IS AT ALL TIMES COMPLIANT WITH THE CONDITIONS OF THE NATIONAL ROAD TRAFFIC ACT (93 OF 1996) AND THE NATIONAL LAND TRANSPORT ACT (ACT 5 OF 2009). (J) THAT THE SERVICE AUTHORIZED BY THE OPERATING LICENCES IS AT ALL TIMES PROVIDED IN A MANNER THAT IS SAFE FOR PASSENGERS AND THAT PASSENGERS ARE AT ALL TIMES TREATED WITH RESPECT AND DIGNITY. (K) THAT THE OPERATING LICENCE ONLY BE USED IN RESPECT OF THE VEHICLE SPECIFIED THEREIN. (L) THE OPERATOR MUST ENSURE THAT THE DRIVER OF THE VEHICLE SPECIFIED IN THE OPERATING LICENCE IS PROPERLY LICENCED AND HOLD THE REQUIRED PROFESSIONAL DRIVING PERMIT (PRDP). (M) THAT THE OPERATOR AND HIS OR HER AUTHORISED EMPLOYEE ALWAYS MAINTAIN GOOD RELATIONS WITH THE GOVERNMENT DEPARTMENTS. (N) THE OPERATOR OR HIS OR HER AUTHORISED EMPLOYEES MAY NOT THREATEN OR INTIMIDATE ANY PERSON OR FELLOW OPERATORS. (O) WHERE THE OPERATOR OR HIS OR HER AUTHORISED EMPLOYEES IS INVOLVED IN VIOLENT CONFRONTATIONS, THE OPERATING LICENCE WILL BE SUMMARILY CANCELLED USING THE PROVISIONS OF SECTION 79 OF THE NLTA. (P) THE OPERATOR AND HIS OR HER AUTHORISED EMPLOYEES MAY NOT DISRUPT ANY GOVERNMENT MEETINGS. (Q) IF THE OPERATING LICENCE SPECIFIES AN AREA FOR PICKING UP PASSENGERS SUCH A VEHICLE MAY: LEAVE THE AREA OR ZONE DESCRIBED IN THE OPERATING LICENCE IF, ON THE RETURN JOURNEY, IT IS TO CARRY THE SAME PASSENGERS THAT IT CARRIES ON THE OUTWARD JOURNEY OR IF THE VEHICLE IS TO RETURN TO THAT AREA EMPTY; AND PICK UP PASSENGERS OUTSIDE THAT AREA OR ZONE IF THE FARE IS PRE-BOOKED AND THE PASSENGERS WILL RETURN TO SUCH AREA. (R) A DUPLICATE ORIGINAL OPERATING LICENCE MARKED "FOR THE FILE" HAS BEEN TSSUED FOR THE SAME VEHICLE. THE SERIAL NUMBER OF THIS FACE VALUE DOCUMENT IS 3433058. THIS DUPLICATE DOCUMENT MUST BE KEPT IN A SAFE PLACE BY THE OPERATOR (NOT IN THE VEHICLE) AND CANNOT BE USED TO PROVIDE ANY FORM OF PUBLIC TRANSPORT SERVICE. (S) WHERE THE ORIGINAL OPERATING LICENCE "MARKED FOR THE VEHICLE" IS LOST OR DAMAGED, THE HOLDER MUST IMMEDIATELY APPLY FOR A DUPLICATE OPERATING LICENCE. THE DUPLICATE ORIGINAL OPERATING LICENCE MARKED "FOR THE FILE" MAY HOWEVER BE USED BY THE OPERATOR DURING COURT CASES TO SHOW THAT THE VEHICLE IS LINKED TO A VALID OPERATING LICENCE. (T) WHERE THE DUPLICATE ORIGINAL OPERATING LICENCE MARKED "FOR THE FILE"

IS

USED TO PROVIDE A PUBLIC TRANSPORT SERVICE WITH A VEHICLE NOT SPECIFIED THEREIN (DIFFERENT REGISTRATION, CHASSIS OR ENGINE NUMBER), THE OPERATING LICENCE WILL BE SUMMARILY WITHDRAWN USING THE PROVISIONS OF SECTION 79 OF THE NATIONAL LAND TRANSPORT ACT (ACT NO.5 OF 2009). IN SUCH CASES, THE OPERATOR WILL HAVE TO SURRENDER BOTH ORIGINAL OPERATING LICENCES AS WELL AS DISTINGUISHING MARKS RELATING TO THE SERVICE. SPECIAL CONDITIONS FOR BASE OPERATING LICENCE HOLDERS (CITY OF CAPE TOWN) _____ - THE USE OF ANY RANK IN THE CITY OF CAPE TOWN IS PROHIBITED. - THE VEHICLE MAY NOT USE THE RANKS IN THE WATERFRONT. - THE OPERATOR IS REQUIRED TO SUBMIT HIS LOGBOOK ON A 3 MONTHLY BASIS AS PROOF OF CONTINUOUS OPERATION. - THE SERVICE AUTHORISED BY THE OPERATING LICENCE MUST COMMENCE WITHIN 90 DAYS FROM THE ISSUE DATE OF THE OPERATING LICENCE INCREASE IN TARIFFS FOR METERED TAXI _____ FLAGFALL..... R5.00 R13.00 PER KILOMETRE R60.00 WAITING TIME OP.8235819. (2) MGULI CHIEF MPUMZI CM ID NO 6407035796086. (3) DISTRICT: WYNBERG. POSTAL ADDRESS: WJM HOSTEL, NY 119 ROOM 40, GUGULETU, 7750. (4) ADDITIONAL AUTHORITY, PERMIT NO. 1780322/2 FROM MGULI CHIEF MPUMZI CM (13 X PASSENGERS, DISTRICT: WYNBERG). (5) 1 X 13 PASSENGERS. (6) THE CONVEYANCE OF TAXI PASSENGERS. (7) AUTHORITY: Permit No. 1780322/2 14 NYANGA - KILLARNEY _____ FROM THE TAXI RANK AT NYANGA, RIGHT INTO EMMS DRIVE, RIGHT INTO SITHANDATHU STREET, LEFT INTO NTLANGANO STREET, INTO QUARRY ROAD, LEFT INTO N2, RIGHT INTO VANGUARD DRIVE, LEFT AT OFF-RAMP TO BOSMANSDAM ROAD, PROCEED ALONG BOSMANSDAM ROAD, RIGHT INTO MONTAGUE DRIVE, RIGHT AT KOEBERG ROAD, LEFT INTO BLAAUWBERG ROAD, RIGHT INTO MARINE DRIVE TO BLUE PETER HOTEL, BLAAUWBERG, PROCEED OVER THE R27, WEST COAST TO N7, RIGHT INTO N7, ALONG Ν7 TO POTSDAM ROAD, RIGHT INTO POTSDAM ROAD, ALONG POTSDAM ROAD TO TAXI RANK AT KILLARNEY AND RETURN ALONG THE SAME ROUTE. 15 NYANGA - ATHLONE _____ FROM TAXI RANK AT NYANGA, RIGHT INTO EMMS DRIVE, LEFT INTO TERMINUS ROAD, RIGHT INTO NY78, LEFT INTO NY5, RIGHT INTO NY6, LEFT INTO NY108, INTO KLIPFONTEIN ROAD, LEFT INTO OLD KLIPONTEIN ROAD TO TAXI RANK AT ATHLONE RAILWAY STATION AND RETURN ALONG THE SAME ROUTE. 16 NYANGA - MOWBRAY ------FROM TAXI RANK AT NYANGA, RIGHT INTO EMMS DRIVE, LEFT INTO TERMINUS ROAD, RIGHT INTO NY78, LEFT INTO NY5, RIGHT INTO NY6, LEFT INTO NY108, INTO KLIPFONTEIN ROAD WHICH BECOMES DURBAN ROAD TO TAXI RANK AT THE EASTERN SIDE OF MOWBRAY RAILWAY AND RETURN ALONG THE SAME ROUTE. 17 NYANGA - CAPE TOWN _____ FROM NYANGA TAXI RANK, RIGHT INTO EMMS DRIVE, LEFT INTO TERMINUS ROAD, RIGHT INTO NY6, LEFT INTO NY108 WHICH BECOMES KLIPFONTEIN ROAD, RIGHT INTO

DUINEFONTEIN ROAD, INO N2 WHICH BECOMES SETTLERS WAY, EASTERN BOULEVARD, LET INTO OSWALD PIROW ROAD, RIGHT INTO STATION DECK CAPE TOWN AND RETURN. R59 NYANGA-CENTURY CITY (VIA BOSMANDAM PAD): _____ FROM NYANGA CENTRAL MINIBUS TAXI TERMINUS SITUATED AT C/O EMMS DRIVE AND SITHANDATU AVENUE, RIGHT INTO EMMS DRIVE, RIGHT INTO SITHANDATHU AVENUE, LEFT INTO GREAT DUTCH ROAD, LEFT INTO NTLANGANO CRESCENTINTO BORCHERDS QUARRY ROAD, LEFT INTO N2 PROCEED ALONG N2 LEFT AT OFF-RAMP ONTO VANGUARD DRIVE RIGHT INTO VANGUARD DRIVE PROCEED ALONG VANGUARD DRIVE LEFT AT OFF-RAMP INTO BOSMANSDAM ROAD, PROCEEED ALONG BOSMANSDAM ROAD, LEFT INTO RATANGA ROAD, LEFT INTO CENTURY CITY PUBLIC TRANSPORT INTERCHANGE AND RETURN ALONG THE SAME ROUTE. R60 NYANGA -CENTURY (VIA N1 -SABLE ROAD): _____ FROM NYANGA CENTRAL MINIBUS TAXI TERMINUS SITUATED AT C/O EMMS DRIVE AND SITHANDATU AVNUE, RIGHT INTO EMMS DRIVE, RIGHT INTO SITHANDATU AVENUE, LEFT INTO GREAT DUTCH ROAD, LEFT INTO NTLANGANO CRESCENT INTO BORCHERDS QUARRY ROAD, LEFT INTO N2 PROCEED ALONG N2 LEFT AT OFF-RAMP ONTO VANGUARD DRIVE RIGHT INTO VANGUARD DRIVE PROCEED ALONG VANGUARD DRIVE LEFT AT OFF -RAMP ONTO N1 RIGHT INTO SABLE ROAD WHICH BEC OMES RATANGA ROAD, RIGHT INTO CENTURY CITY PUBLIC TRANSPORT INTERCHANGE AND RETURN ALONG THE SAME ROUTE. ADDITIONAL AUTHORITY _____ A53 NYANGA - UMTATA _____ FROM THE TAXI RANK IN NYANGA, INTO SITHANDDATU DRIVE, LEFT INTO ZWELITSHA DRIVE, LEFT INTO MILLER ROAD, RIGHT INTO OWEN ROAD, RIGHT INTO KLIPFONTEIN ROAD, LEFT INTO QUARRY ROAD, RIGHT INTO SETTLERS WAY (N2), LEFT ONTO R300, RIGHT ONTO N1, ALONG N1 TO BEAUFORT WEST, RIGHT ONTO R61, ALONG R61 TO ABERDEEN, LEFT ONTO R57 TO GRAAF-REINET, RIGHT ONTO R61 TO TAXI RANK IN UMTATA AND RETURN ALONG THE SAME ROUTE. NYANGA - TELLE BRIDGE _____ FROM TAXI RANK AT NYANGA, INTO SITHANDATU DRIVE, LEFT INTO ZWELITSHA DRIVE, LEFT INTO MILLER ROAD, RIGHT INTO OWEN ROAD, RIGHT INTO KLIPFONTEIN ROAD, LEFT INTO QUARRY ROAD, RIGHT INTO SETTLERS WAY (N2), LEFT INTO R300, RIGHT INTO R58 TO LADY GREY, RIGHT INTO R393 TO STERKSPRUIT ONTO PALMIET AT TELLE BRIDGE AND RETURN ALONG THE SAME ROUTE. A55 NYANGA - KING WILLIAMSTOWN ------FROM THE TAXI RANK IN NYANGA, INTO SITHANDDATU DRIVE, LEFT INTO ZWELITSHA DRIVE, LEFT INTO MILLER ROAD, RIGHT INTO OWEN ROAD, RIGHT INTO KLIPFONTEIN ROAD, LEFT INTO QUARRY ROAD, RIGHT INTO SETTLERS WAY (N2), LEFT ONTO R300, RIGHT ONTO N1, ALONG N1 TO BEAUFORT WEST, RIGHT ONTO R61, ALONG R61 TO ABERDEEN, LEFT ONTO R57 TO GRAAF-REINET, RIGHT ONTO R63 TO KEISKAMMAHOEK, PROCEED ALONG R352 TO TANDALA, LEFT ONTO N2 TO KING WILLIAMS TOWN, RIGHT INTO WELLINGTON STREET TO TAXI RANK IN KING WILLIAMS TOWN AND RETURN ALONG THE SAME ROUTE.

A56 NYANGA - EAST LONDON _____ FROM THE TAXI RANK IN NYANGA, INTO SITHANDDATU DRIVE, LEFT INTO ZWELITSHA DRIVE, LEFT INTO MILLER ROAD, RIGHT INTO OWEN ROAD, RIGHT INTO KLIPFONTEIN ROAD, LEFT INTO QUARRY ROAD, RIGHT INTO SETTLERS WAY (N2), ALONG N2 TO EAST LONDON AND RETURN ALONG THE SAME ROUTE. 196 NYANGA - GAUTENG _____ FROM NYANGA TAXI RANK, TURN RIGHT INTO EMM'S DRIVE, TURN RIGHT INTO TERMINUS ROAD, TURN LEFT INTO NTLANGANISO ROAD PROCEED STRAIGHT INTO M22, TURN RIGHT INTO R300, TURN RIGHT INTO N1 PAARL, INTO HUGUENOT TUNNEL INTO WORCESTER, INTO TOUWS RIVER, INTO N1 LAINGSBURG, INTO N1 BEAUFORT WEST, INTO N1 THREE SISTERS, TURN LEFT INTO N12 VICTORIA WEST, INTO N12 BRITS TOWN, INTO N12 HOPE TOWN, INTO N12 KIMBERLEY, INTO N12 WARRENTON, INTO CARLTONVILLE, TURN RIGHT INTO M1 PROCEED STRAIGHT INTO SMITH STREET, TURN RIGHT INTO WANDERES STREET TO TAXI RANK IN GAUTENG AND RETURN. 197 NYANGA - GAUTENG _____ FROM NYANGA TAXI RANK, TURN RIGHT INTO EMM'S DRIVE, TURN RIGHT INTO TERMINUS ROAD, TURN LEFT INTO NTLANGANISO ROAD, PROCEED STRAIGHT INTO M22. TURN RIGHT INTO R300, TURN RIGHT INTO N1 PAARL, INTO HUGUENOT TUNNEL, TNTO WORCESTER INTO TOUWS RIVER INTO N1 LAINGSBURG, INTO N1 BEAUFORT WEST, TNTO N1 THEE SISTERS, INTO N1 RICHMOND, INTO HANOVER INTO COLESBURG, TURN LEFT INTO N1 INTO BLOEMFONTEIN, TURN RIGHT INTO CHURCH STREET, PROCEED STRAIGHT INTO TAXI RANK IN BLOEMFONTEIN DROP-OFF BACK INTO CHURCH STREET, TURN RIGHT INTO N1 INTO N5 INTO WINBURG, TURN LEFT INTO N1 INTO VENTERSBURG, INTO KROONSTAD N1, INTO THE TOLLGATE INTO SMITH STREET AND RETURN RIGHT INTO WANDERES STREET TO TAXI RANK IN GAUTENG AND RETURN. OP.8235825. (2) BOOI ZWELETEMBA Z ID NO 7009165951082. (3) DISTRICT: WYNBERG. POSTAL ADDRESS: 1575 CARA, PHUMLANI, LOTUS RIVER, 7945. (4) NEW APPLICATION. (5) 1 X 15 PASSENGERS. (6) THE CONVEYANCE OF OTHER. (7) AUTHORITY: CHARTER SERVICE FROM PICK UP POINTS SITUATED WITHIN A RADIUS OF 35KM FROM PLACE OF BUSINESS SITUATED AT NO.27 CAPA-CAPA ROAD, PHUMLANI, GRASSY PARK TO POINTS WITHIN THE R.S.A AND RETURN. OP.8236508. (2) DANIELS PHILIP P ID NO 3607065075086. (3) DISTRICT: GOODWOOD. POSTAL ADDRESS: 35 SKEPEPLEIN, FACTRETON, FACTRETON, 7405. (4) NEW APPLICATION. (5) 1 X 9 PASSENGERS. (6) THE CONVEYANCE OF OTHER. (7) AUTHORITY: SCHOLARS SERVICE _____ FROM HOME ,35 SKEPELPLEIN, FACTRETON, LEFT INTO LYSANDER STREET, RIGHT INTO TYPHOON STREET, LEFT INTO LUGMAG AVENUE, LEFT INTO SUNDERLAND STREET, LEFT INTO 18TH AVENUE, STRAIGHT UP ACRE ROAD INTO 6TH AVENUE, RIGHT INTO 10TH AVENUE, LEFT INTO 11TH AVENUE, LEFT INTO 6TH AVENUE, RIGHT INTO 7TH

No. 35418 47

AVENUE, LEFT INTO DAPPER WAY, LEFT INTO 14TH AVENUE, LEFT INTO FACTRETON AVENUE, LEFT INTO ALABAMA ROAD, RIGHT INTO WELLESLEY STREET, LEFT INTO SUNDERLAND STREET, RIGHT INTO PATRYSPLEIN, LEFT INTO FORTRESS STREET, RIGHT INTO LUGMAG AVENUE, LEFT INTO STUKA STREET, LEFT INTO TYPHOON STREET, RIGHT INTO LYSANDER STREET, RIGHT INTO FACTRETON AVENUE, RIGHT INTO AVRO AVENUE ΑТ SHAWCO EDUCARE CENTRE. SECOND ROUTE _____ LEFT INTO FACTRETON AVENUE, LEFT INTO LUGMAG AVENUE, LEFT INTO SUNDERLAND STREET, LEFT INTO SOLDAAT PLEIN, RIGHT INTO FORTRESS STREET, RIGHT INTO MATROOS PLEIN, LEFT INTO SUNDERLAND, RIGHT INTO VLIEGTUIG AVENUE, LEFT INTO VENTURE, RIGHT INTO WELLESLEY, LEFT INTO 13TH AVENUE, RIGHT INTO SUNDERLAND, LEFT INTO 12TH AVENUE, RIGHT INTO AVRO AVENUE, BACK TO SHAWCO. THIRD ROUTE _____ FROM SHAWCO LEFT INTO FACTRETON AVENUE, INTO LUGMAG AVENUE, RIGHT INTO VENTURA, LEFT INTO GLIDER CRESCENT, RIGHT INTO LUGMAG AVENUE, RIGHT INTO VENTURA, LEFT INTO 12TH AVENUE, RIGHT INTO AVRO AVENUE BACK TO SHAWCO CRECHE. OP.8236510. (2) STATA M ID NO 7610165537084. (3) DISTRICT: BELLVILLE. POSTAL ADDRESS: 19103 SMANYA STREET, BLOEKOMBOS, KRAAIFONTEIN, 8000. (4) NEW APPLICATION. (5) 1 X 14 PASSENGERS. (6) THE CONVEYANCE OF OTHER. (7) AUTHORITY: CHARTER SERVICE _____ FROM PICK UP POINTS WITHIN THE RADIUS OF 50KM FROM PLACE OF BUSINESS AT NO.19103 SMANYA STREET, BLOEKOMBOS, KRAAIFONTEIN TO POINTS WITHIN THE R.S.A NAD RETURN. OP.8236511. (2) MBIKO A ID NO 8308105635089. (3) DISTRICT: WYNBERG. POSTAL ADDRESS: 77 ZONE 2, LANGA, CAPE TOWN, 7764. (4) NEW APPLICATION. (5) 1 X 14 PASSENGERS. (6) THE CONVEYANCE OF OTHER. (7) AUTHORITY: CHARTER SERVICE _____ FROM PICK UP POINTS WITHIN A RADIUS OF 40KM FROM THE PLACE OF BUSINESS SITUATED AT NO.77, ZONE 2, LANGA TO PLACES WITHIN THE R.S.A AND RETURN. OP.8236661. (2) PANILLUS HOLDINGS PTY LTD ID NO 6200433107. (3) DISTRICT: BELLVILLE. POSTAL ADDRESS: P.O. BOX 839, BELLVILLE, 7535. (4) NEW APPLICATION. (5) 1 X 61 PASSENGERS. (6) THE CONVEYANCE OF OTHER. (7) AUTHORITY: CHARTER SERVICE _____ FROM PLACE OF BUSINESS WITH A RADIUS OF 35KM IN THE R.S.A AND RETURN. OP.8236674. (2) SHAWCO COMMUNITY TRANSPORT SERVICES PTY ID NO 200701937407. (3) DISTRICT: CAPE TOWN. POSTAL ADDRESS: PO BOX 5344, CAPE TOWN, CAPE TOWN, 8000. (4) NEW APPLICATION. (5) 1 X 7 PASSENGERS. (6) THE CONVEYANCE OF OTHER. (7) AUTHORITY: CHARTER SERVICE FROM PICK UP POINTS WIHTIN A RADIUS OF 25KM FROM SHAWCO HEAD OFFICE, BREAMER COTTAGE, FACULTY OF HEALTH SCIENCE UCT, ANZIO ROAD, OBSERVATORY, TO POINTS WITHIN THE WESTERN CAPE AND RETURN. THE CONVEYANCE OF:

A) STUDENTS OF THE UNIVERSITY OF CAPE TOWN; B)VISITORS TO SHAWCO; PARTICIPANTS AND BENEFICIARIES OF SHAWCO SERVICES. FROM PICK UP POINTS WITHIN A RADIUS OF 25KM FROM SHAWCO HEAD OFFICE, BREAMER COTTAGE, FACULTY OF HEALTH SCIENCE UCT, ANZIO ROAD, OBSERVATORY, TO POINTS WITHIN THE WESTERN CAPE AND RETURN. OP.8236678. (2) SHAWCO COMMUNITY TRANSPORT SERVICES PTY ID NO 200701937407. (3) DISTRICT: CAPE TOWN. POSTAL ADDRESS: PO BOX 5344, CAPE TOWN, CAPE TOWN, 8000. (4) NEW APPLICATION. (5) 1 X 7 PASSENGERS. (6) THE CONVEYANCE OF OTHER. (7) AUTHORITY: CHARTER SERVICE _____ FROM PICK UP POINTS WIHTIN A RADIUS OF 25KM FROM SHAWCO HEAD OFFICE, BREAMER COTTAGE, FACULTY OF HEALTH SCIENCE UCT, ANZIO ROAD, OBSERVATORY, TO POINTS WITHIN THE WESTERN CAPE AND RETURN. THE CONVEYANCE OF: A) STUDENTS OF THE UNIVERSITY OF CAPE TOWN; B)VISITORS TO SHAWCO; PARTICIPANTS AND BENEFICIARIES OF SHAWCO SERVICES. FROM PICK UP POINTS WITHIN A RADIUS OF 25KM FROM SHAWCO HEAD OFFICE, BREAMER COTTAGE, FACULTY OF HEALTH SCIENCE UCT, ANZIO ROAD, OBSERVATORY, TO POINTS WITHIN THE WESTERN CAPE AND RETURN. OP.8236763. (2) DAMANE MKUSELI M ID NO 5512265655083. (3) DISTRICT: WYNBERG. POSTAL ADDRESS: NY64 NO.36, GUGULETU, 7750. (4) NEW APPLICATION. (5) 1 X 15 PASSENGERS. (6) THE CONVEYANCE OF TAXI PASSENGERS. (7) AUTHORITY: 5 GUGULETU - CLAREMONT ------FROM TAXI RANK AT NY 1 AND KLIPFONTEIN ROAD GUGULETU, RIGHT INTO NY 1, LEFT INTO NY 75, RIGHT INTO NY 72, RIGHT INTO LANSDOWNE ROAD, RIGHT INTO JAN SMUTS DRIVE, LEFT INTO TURFHALL ROAD, RIGHT INTO PRINCE ARTHUR ROAD, LEFT INTO LANSDOWNE ROAD, ALONG LANSDOWNE ROAD WHICH BECOMES STANHOPE ROAD, RIGHT INTO STATION ROAD TO TAXI RANK AT RAILWAY STATION CLAREMONT AND RETURN ALONG THE SAME ROUTE. F53 GUGULETU - CLAREMONT VIA WYNBERG ------FROM TAXI RANK IN GUGULETU. INTO NY 1, ALONG NY 1 TO LANSDOWNE ROAD, AROUND WETTON CIRCLE, INTO WETTON ROAD, ALONG WETTON ROAD, OVER ROSMEAD AVE, LEFT INTO MORON ROAD TO TAXI RANK IN WYNBERG, FROM TAXI RANK IN MOROM ROAD WYNBERG, RIGHT INTO CHURCH STREET, RIGHT INTO EGHAM ROAD, LEFT INTO WETTON ROAD, RIGHT INTO MAIN ROAD, ALONG MAIN ROAD, RIGHT INTO RALPH STREET CLAREMONT, LEFT INTO FIR STREET TO TAXI RANK IN CLAREMONT SUBJECT TO THE CONDITION THAT NO PASSENGERS ARE PICKED-UP IN MAIN ROAD BETWEEN WYNBERG AND CLAREMONT AND FURTHER THAT PASSENGERS ARE ONLY DROPPED-OFF IN WYNBERG AND NOT PICKED-UP. OP.8236964. (2) MATSOSO BUTI DAVID BD ID NO 5708095277086. (3) DISTRICT: WORCESTER. POSTAL ADDRESS: AMANDELSTRAAT 1, HEXPARK, WORCESTER, 6850. (4)

NEW APPLICATION. (5) 1 X 23 PASSENGERS. (6) THE CONVEYANCE OF OTHER. (7) AUTHORITY: CHARTER SERVICE -----FROM 1 AMANDEL STREET HEXPARK, WORCESTER WITHIN A RADIUS OF 35KM TO POINTS WITHIN THE REPUBLIC OF SOUTH AFRICA AND RETURN. OP.8236973. (2) MAQUNGU MALIBONGWE MELVIN MM ID NO 6707215531082. (3) DISTRICT: WYNBERG. POSTAL ADDRESS: 909 NEW FLATS, LANGA, 7455. (4) NEW APPLICATION. (5) 1 X 15 PASSENGERS. (6) THE CONVEYANCE OF TAXI PASSENGERS. (7) AUTHORITY: E43 SAMORA MACHEL - CAPE TOWN ------FROM SAMORA MACHEL, INTO CHRIS HANI CRESCENT, RIGHT INTO OLIVER THAMBO DRIVE, RIGHT INTO VANGUARD DRIVE, LEFT ONTO N2, ALONG N2 WHICH BECOMES SETTLERS WAY, WHICH BECOMES EASTERN BOULEVARD, LEFT INTO OSWALD PIROW STREET, RIGHT ONTO TOP DECK CAPE TOWN RAILWAY STATION CAPE TOWN AND RETURN ALONG THE SAME ROUTE SUBJECT TO THE CONDITION THAT ON THE FORWARD JOURNEY NO PASSENGERS ARE PICKED -UP AFTER LEAVING SAMORA MACHEL AND ON THE RETURN JOURNEY NO PASSENGERS ARE DROPPED -OFF BEFORE REACHING SAMORA MACHEL. OP.8238608. (2) PHIKE BALEKILE NELSON BN ID NO 7004155775088. (3) DISTRICT: KNYSNA. POSTAL ADDRESS: 7845 PHASE 3, KWANOKUTHULA, PLETTENBERG BAY, 6600. (4) NEW APPLICATION. (5) 1 X 15 PASSENGERS. (6) THE CONVEYANCE OF TAXI PASSENGERS. (7) AUTHORITY: PLETTENBERG BAY - KNYSNA _____ VANAF TAXI STAANPLEK TE PLETTENBERG BAAI IN HOOGSTRAAT, REGS IN MARINE WEG, LINKS IN N2, KOPPEL AAN HOOFSTRAAT KNYSNA, LINKS IN GREY STRAAT, LINKS IN NELSON STRAAT, NA TAXI STAANPLEK TE KNYSNA EN TERUG OOR DIESELFDE ROETE. BOSSIESGIF-PLETTENBERG BAY _____ VANAF BOSSIESGIF IN THERON STRAAT REGS IN HUTCHINSONSTRAAT, LINKS IN FARRIS STRAAT, LINKS IN TRUTER STRAAT OOR N2 IN MARINE DRIVE, LINKS IN HOOGSTRAAT BY TAXI RANK PLETTENBERG BAAI EN TERUG. OP.8239133. (2) NCEDEKA COACH TOURS NCEDEKA ID NO 200705334023. (3) DISTRICT: WYNBERG. POSTAL ADDRESS: 50 CURRY STREET, DUNOON, MILNERTON, 7441. (4) NEW APPLICATION. (5) 1 X 22 PASSENGERS. (6) THE CONVEYANCE OF OTHER. (7) AUTHORITY: BUS PASSENGERS AND THEIR PERSONAL EFFECTS _____ ROUTE 1 _____ FROM STOCK ROAD BUS RANK, PHILIPPI EAST VIA STOCK ROAD AND TURN LEFT INTO R300, TURN RIGHT INTO N1, PAARL, WORCESTER, LAINGSBURG, LEEU GAMKA, BEAUFORT WEST, ABERDEEN, GRAAFF REINET, PEARSTON, COOKHOUSE, SOMERSET WEST. BEDFORD, ADELAIDE, FORT BEAUFORT, ALICE, KING WILLIAM'S TOWN, MARKET SQUARE, TO EAST LONDON AND RETURN SAME ROUTE. ROUTE 2 FROM STOCK ROAD BUS RANK PHILIPPI EAST, VIA STOCK ROAD AND TURN LEFT INTO R300, TURN RIGHT INTO N1, PAARL, WORCESTER, LAINGSBURG, BEAUFORT WEST,

ABERDEEN, GRAAFF REINET, CRADOCK, TARKASTAD, QUEENSTOWN, COFIMVABA, TSOMO, NGQAMAKHWE, IDUTYWA, TO WILLOWVALE AND RETURN SAME ROUTE. ROUTE 3 _____ FROM STOCK ROAD BUS RANK, PHILIPPI EAST, VIA STOCK ROAD, AND TURN LEFT INTO R300, TURN RIGHT INTO N1, PAARL, WORCESTER, LAINGSBURG, LEEU GAMKA, BEAUFORT WEST, ABERDEEN, GRAAFF REINET, CRADOCK, TARKASTAD, QUEENSTOWN, COFIMVABA, ENGCOBO, UMTATA, TSOLO, QUMBU, MOUNT FRERE AND RETURN. ROUTE 4 _____ FROM STOCK ROAD BUS RANK, PHILIPPI EAST, VIA STOCK ROAD, AND TURN LEFT TNTO R300, TURN RIGHT INTO N1, PAARL, WORCESTER, LAINGSBURG, LEEU GAMKA, BEAUFORT WEST, ABERDEEN, GRAAFF REINET, MIDDELBURG, STEYNSBURG, MOLTENO, DORDRECHT, INDWE, ELLIOT, UGIE, MACLEAR, MOUNT FLETCHER TO MATATIEL AND RETURN. ROUTE 5 FROM STOCK ROAD BUS RANK, PHILIPPI EAST VIA STOCK ROAD, AND TURN LEFT INTO R300, TURN RIGHT INTO N1, PAARL, WORCESTER, LAINGSBURG, LEEU GAMKA, BEAUFORT WEST, ABERDEEN, GRAAFF REINET, MIDDELBURG, STEYNSBURG, MOLTENO, DORDRECHT, INDWE, ELLIOT, UGIE, MACLEAR, TSOLO, QUMBU, MOUNT FRERE, LIBÓDE. LUSIKISIKI AND RETURN. ROUTE 6 FROM STOCK ROAD BUS RANK, PHILIPPI EAST VIA STOCK ROAD, TURN LEFT INTO R300, TURN RIGHT INTO N1, PAARL, WORCESTER, LAINGSBURG, LEEU GAMKA, BEAUFORT WEST, THREE SISTERS, RICHMOND, HANOVER, VENTERSTAD, BURGERSDORP, ALIWAL NORTH, HERSCHEL TO STERKSPRUIT AND RETURN. ROUTE 7 _____ FROM STOCK ROAD BUS RANK PHILIPPI EAST VIA STOCK ROAD, AND TURN LEFT INTO R300, TURN RIGHT INTO N1, PAARL, WORCESTER, LAINGSBURG, LEEU GAMKA, BEAUFORT WEST, ABERDEEN, GRAAFF REINET CRADOCK, TARKASTAD, QUEENSTOWN, LADY FRERE TO CALA AND RETURN. TIMETABLE: _____ FORWARD JOURNEY JOE GQABI WESTERN CAPE SUNDAY DEPART 11H00; SUNDAY ARRIVAL 06H00, MONDAY DEPART 19H00; ARRIVAL MONDAY 10H00 TUESDAY DEPART - 19H00; TUESDAY 10H00; WEDNESDAY DEPART 19H00; WEDNESDAY 10H00 THURSDAY DEPART 19H00; THURSDAY 10H00 FRIDAY DEPART 19H00; FRIDAY 10H00 SATURDAY DEPART 19H00. SATURDAY 10H00. RETURN JOURNEY _____ WESTERN CAPE JOE GQABI SUNDAY DEPART 10H00; SUNDAY ARRIVAL 06H00; MONDAY DEPART 10H00; MONDAY ARRIVAL 06H00 TUESDAY DEPART 10H00; TUESDAY ARRIVAL 06H00

WEDNESDAY DEPART 10H00; THURSDAY DEPART 10H00; FRIDAY DEPART 10H00; SATURDAY DEPART 10H00. WEDNESDAY ARRIVAL 06H00 THURSDAY ARRIVAL 06H00; FRIDAY ARRIVAL 06H00; SATURDAY ARRIVAL 06H00.

OP.8239156. (2) KHOSA CHARLS C ID NO 8508205821089. (3) DISTRICT: STRAND. POSTAL ADDRESS: 26138 MGIDLANA STREET, ASANDA VILLAGE, STRAND, 7152. (4) NEW APPLICATION. (5) 1 X 14 PASSENGERS. (6) THE CONVEYANCE OF OTHER. (7) AUTHORITY: CHARTER SERVICE

FROM PICK UP POINTS WITHIN A RADIUS OF 50 KM FROM PLACE OF BUSINESS SITUATED AT 26138 MGIDLANA STREET, ASANDA VILLAGE, STRAND TO POINTS WITHIN THE RSA AND RETURN.

OP.8241451. (2) NGIXI LUVUYO WILSON LW ID NO 6210125940089. (3) DISTRICT: GEORGE. POSTAL ADDRESS: BOX 3680, GEORGE INDUSTRIA, GEORGE, 6530. (4) NEW APPLICATION. (5) 1 X 13 PASSENGERS. (6) THE CONVEYANCE OF TAXI PASSENGERS. (7) AUTHORITY: GEORGE TO GRAAFF REINETT M4 ******

VIA KNYSNA, VIA PLETTENBERGBAY, VIA HUMANSDORP, VIA PORT ELIZABETH, VIA GRAHAMSTOWN, VIA FORT BEAUFORT, VIA SEYMORE. PROCEED TO WHITTLESEA TAXI RANK, DROP OFF AND PICK UP AT ROSE STREET AND RETURN VIA THE SAME ROUTE. GEORGE TO QUEENSTOWN M2 ******

FROM THEMBALETHU TAXI RANK TURN RIGHT ONTO SANDKRAAL ROAD VIA UNIONDALE, VIA WILLOWMORE, VIA GRAAFREINET ONTO THE N1 TO R61 ROAD VIA BEESEN STREET TAXI RANK AT CRADOCK, VIA TORKASTAD, PROCEED TO QUEENSTOWN TAXI RANK NEXT TO BOXER WHOLESALE DROP OFF AND PICK UP AND RETURN VIA SAME ROUTE. GEORGE TO BELLVILLE 066 *****

FROM THEMBALETHU TAXI RANK TURN RIGHT ONTO SANDKRAAL ROAD, TURN LEFT ON N2, TURN LEFT VIA MOSSELBAY, VIA RIVERSDALE, VIA SWELLENDAM, VIA RIVIERSONDEREND,VIA GRABOUW,VIA SOMERSET WEST, PROCEED TO BELLVILLE TAXI

RANK, DROP OFF AND PICK UP AND RETURN VIA THE SAME ROUTE. GEORGE TO PORT ELIZABETH M3

FROM THEMBALETHU TAXI RANK, TO SANDKRAAL ROAD ONTO THE N2 VIA KNYSNA, VIA PLETTENBERGBAY,VIA HUMANSDORP,VIA HUMANSDORP, VIA JEFFREYSBAY ENTER UITENHAGE ROAD TO NYLEKISA ROAD, TO STRUANDALE ROAD, TURN RIGHT AND PROCEED TO NJOLI SQUARE TAXI RANK DROP OFF AND PICK UP AND RETURN VIA THE SAME ROUTE. GEORGE TO UMTATA N61

FROM THEMBALETHU TAXI RANK, TO SANDKRAAL ROAD, ONTO N2 VIA KNYSNA, VIA PLETTENBERG BAY, VIA HUMANSDORP, VIA PORT ELIZABETH, VIA GRAHAMSTOWN VIA

KING WILLIAMSTOWN, VIA KOMGA, VIA BUTTTERWORTH TO UMTATA TAXI RANK AND RETURN BACK VIA THE SAME ROUTE. GEORGE TO UMQANDULI N62 _____ FROM THEMBALETHU TAXI RANK, TO SANDKRAAL ROAD, ONTO N2 VIA KNYSNA, VIA PLETTENBERG BAY, VIA HUMANSDORP, VIA PORT ELIZABETH, VIA GRAHAMSTOWN, VIA KING WILLIAMSTOWN, VIA KOMGA, VIA BUTTERWORTH, VIA IDUTYWA TURN RIGHT TO UMQANDULI AND RETURN BACK VIA SAME ROUTE. GEORGE TO EAST LONDON M6 _____ FROM THEMBALETHU TAXI RANK TO SANDKRAAL ROAD, ONTO N2 VIA KNYSNA , VIA PLETTENBERG BAY, VIA HUMANSDORP, VIA PORT ELIZABETH, VIA PORT ALFRED PROCEED TO EAST LONDON ENTER BUFFALO STREET TURN LEFT TO EMTHINI TAXI RANK IN EAST LONDON AND RETURN BACK VIA THE SAME ROUTE. GEORGE - WORCESTERESTER N64 FROM THEMBALETHU TAXI RANK TO SANDKRAAL ROAD ENTER N2 VIA MOSSELBAY VIA SWELLENDAM VIA ASHTON VIA ROBERTSON PROCEED TO WORCESTER ALONG HIGH STREET, TURN RIGHT AT BARING STREET AAD PROCEED TILL TULBAGH STREET, TURN RIGHT TO TAXI RANK IN TULBAGH STREET AND RETURN ALONG THE SAME ROUTE 880 THEMBALETHU - GEORGE VANAF PUNTE GELEE BINNE DIE WOONGEBIED VAN THEMBALETHU, LANGS SANDKRAALWEG, LINKS IN NGAKANISTRAAT, REGS IN SANDKRAALWEG, LINKS NA NUWE GEBIED SONDER STRAATNAME, LINKS IN SANDKRAALWEG, IN ALBERTSTRAAT, REGS IN CRADOCKSTRAAT, REGS IN TAXI STAANPLEK TE CRADOCKSTRAAT GEORGE EN TERUG OOR DIESELFDE ROETE OP VOORWAARDE DAT GEEN PASSASIERS LANGS SANDKRAALWEG OPGETEL WORD NIE. 752 THEMBALETHU - GEORGE _____ VANAF SANDKRAALWEG THEMBALETHU, IN SANDKRAALWEG, LINKS IN N2, LINKS BY VURK EN AAN TOT BY PICK 'N PAY, DAN TOT BY CHECKERS COURTNAYSTRAAT, AAN TOT BY FRIENDLY GROCER, REGS IN WELLINGTONSTRAAT TOT BY PALLOT DENNEOORD, TERUG IN COURTNAYSTRAAT, REGS IN YORKSTRAAT, LINKS BY DIE HOF, AAN TOT BY AFLAAI PLEK BY GAME, TERUG IN YORK-STRAAT, REGS IN VICTORIASTRAAT, LINKS IN CRADOCKSYTRAAT NA GEORGE TAXI RANK GEORGE EN TERUG OOR DIESELFDE ROETE. N44 THEMBALETHU - OUBAAI GOLF CLUB FROM THEMBALETHU TAXI RANK ONTO SANDKRAAL ROAD TURN RIGHT ONTO N2 VIA PACALTSDORP VIA AIRPORT TURN LEFT TO HEROLDSBAY EXT 1 & 2, PROCEED TO OUBAAI GOLF CLUB, DROP OFF AND PICK UP AND RETURN VIA THE SAME ROUTE. N45 THEMBALETHU - BLANCO _____ FROM THEMBALETHU TAXI RANK TO SANDKRAAL ROAD, ENTER ALBERT STREET, TURN RIGHT TO YORK STREET TURN LEFT ONTO LANGENHOVEN ROAD VIA GEORGE HOSPITAL, TURN LEFT TO BLANCO AND PROCEED TO LINKS DROP OFF, RETURN VIA THE SAME ROUTE. ABOVE ROUTES ARE SUBJECT TO THE FOLLOWING CONDITIONS: A. THAT NO PASSENGERS ARE PICKED UP AT ANY OTHER TAXI RANK. B. THE VEHICLE MUST BE REGISTERED IN THE NAME OF HE LICENCE HOLDER.

C. THE HOLDER OF THIS LICENCE IS PROHIBITED FROM ENTERING INTO

ANY AGREEMENT WHEREBY ANOTHER PARTY IS PERMITTED TO UNDERTAKE ROAD TRANSPORTATION FOR OWN GAIN UNDER AUTHORITY OF THIS LICENCE. D. THE COMPLETE ROUTE MUST BE TRAVERSED AND NOT ONLY A PORTION OF IT. E. THE AUTHORITY IS REVIEWABLE AT ANY TIME. OP.8242986. (2) MQWILANI ALBERT A ID NO 7206056485085. (3) DISTRICT: WYNBERG. POSTAL ADDRESS: B98A IVUZI STREET, SITE C, KHAYELITSHA, 7784. (4) NEW APPLICATION. (5) 1 X 15 PASSENGERS. (6) THE CONVEYANCE OF OTHER. (7) AUTHORITY: CHARTER SERVICE -----FROM THE PICK UP POINTS WITHIN A RADIUS OF 40KM FROM PLACE OF BUSINESS WHICH IS SITUATED AT B98A SITE C, KHAYELITSHA TO POINTS WITHIN THE RSA AND RETURN. OP.8244189. (2) MAYEKI NOMBULELO ELIZABETH NE ID NO 5808080461081. (3) DISTRICT: WORCESTER. POSTAL ADDRESS: P.O. BOX 65, DE DOORNS, 6875. (4) NEW APPLICATION. (5) 1 X 16 PASSENGERS. (6) THE CONVEYANCE OF TAXI PASSENGERS. (7) AUTHORITY: H78 DE DOORNS - WORCESTER _____ VANAF RETIEFSTRAAT DE DOORNS, REGS IN VOORTREKKERWEG, LINKS IN MALHERBESTRAAT, LINKS IN AFDELINGSPAD 1435 VERBY GLEN OAK, EMAWENI, MORESON TOT BY ORCHARD, REGS IN AFDELINGSPAD 1438, VERBY HEXRIVIER, SANDHILLS TOT BY N1, REGS IN N1 VERBY KANETVLEI, DE WET TOT BY WORCESTER, LINKS IN HOOGSTRAAT, LINKS IN ROBERTSON PAD, REGS IN DURBANSTRAAT, LINKS IN ADERLEYSTRAAT TOT BY HOU AREA WORCESTER EN TERUG. N50 DE DOORNS - STERKSPRUIT ------FROM DE DOORNS VIA N1, TOUWSRIVER, LAINGSBURG, BEAUFORT WEST, THREE SISTERS, RICHMOND, COLESBERG, BURGERSDORP, ALIWAL NORTH, LADY GREY TO STERKSPRUIT TAXI RANK AND RETURN VIA THE SAME ROUTE. N51 DE DOORNS - VAALBANK _____ FROM DE DOORNS VIA N1, TOUWSRIVIER, LLAINGSBURG, BEAUFORT WEST, RIGHT IN R61 ABERDEEN, LEFT IN N9, GRAAFF REINET, RIGHT R61 CRADOCK, TARKASTAD, QUEENSTOWN TO R592 NGONYAMA TO VAALBANK AND RETURN VIA THE SAME ROUTE. OP.8244582. (2) NOBLE JAMES J ID NO 6808225304088. (3) DISTRICT: SWELLENDAM. POSTAL ADDRESS: P O BOX 310, BONNIEVALE, 6730. (4) NEW APPLICATION. (5) 1 X 64 PASSENGERS. (6) THE CONVEYANCE OF PERSONS ON A PARTICULAR BUS ROUTE. (7) AUTHORITY: CHARTER SERVICE _____ FROM PLACE OF BUSINESS SITUATED AT 90 FRANSLAAN STREET, BONNIEVALE TO POINTS WITHIN THE REPUBLIC OF SOUTH AFRICA AND RETURN. OP.8244583. (2) NOBLE JAMES J ID NO 6808225304088. (3) DISTRICT: SWELLENDAM. POSTAL ADDRESS: P O BOX 310, BONNIEVALE, 6730. (4) NEW APPLICATION. (5) 1 X 61 PASSENGERS. (6) THE CONVEYANCE OF OTHER. (7) AUTHORITY: CHARTER SERVICE _____ WITH PICK UP RADIUS OF 10 KM FROM PLACE OF BUSINESS SITUATED AT 90

FRANSLAAN STREET, BONNIEVALE TO POINTS WITHIN THE RSA AND RETURN. OP.8244587. (2) KISANA BHIDEKILE ERIC BE ID NO 6203036122087. (3) DISTRICT: WYNBERG. POSTAL ADDRESS: 1048 HOBOLO STREET, OLD CROSSROADS, NYANGA EAST, 7750. (4) NEW APPLICATION. (5) 1 X 13 PASSENGERS. (6) THE CONVEYANCE OF OTHER. (7) AUTHORITY: CHARTER SERVICE _____ FROM PICK UP POINTS WITHIN A RADIUS OF 5 KM FROM PLACE OF BUSINESS SITUATED AT 1048 HOBOLO STREET, OLD CROSS ROADS, NYANGA TO POINTS WITHIN THE R.S.A AND RETURN. OP.8244588. (2) MAFILIKA NTOZELIZWE MICHAEL M ID NO 5807205394086. (3) DISTRICT: WYNBERG. POSTAL ADDRESS: E 70 JORDAN CIRCLE, KHAYELITSHA, KHAYELITSHA, 7784. (4) NEW APPLICATION. (5) 1 X 13 PASSENGERS. (6) THE CONVEYANCE OF OTHER. (7) AUTHORITY: CHARTER SERVICE FROM PICK UP POINTS WITHIN A RADIUS OF 25 KM FROM PLACE OF BUSINESS SITUATED AT E70 JOORDAN CIRCLE, KHAYELITSHA TO POINTS WITHIN THE REPUBLIC OF SOUTH AFRICA AND RETURN. OP.8244592. (2) MAPHEKULA VUYILE V ID NO 5706285743081. (3) DISTRICT: WYNBERG. POSTAL ADDRESS: NY 69 NO. 40, GUGULETU, 7750. (4) NEW APPLICATION. (5) 1 X 15 PASSENGERS. (6) THE CONVEYANCE OF TAXI PASSENGERS. (7) AUTHORITY: SAMORA MACHEL - CLAREMONT FROM SAMORA MACHEL INTO OLIVER TAMBO DRIVE, RIGHT INTO VANGUARD DRIVE, LEFT INTO LANSDOWNE ROAD, RIGHT INTO JAN SMUTS DRIVE, LEFT INTO TURFHALL ROAD, RIGHT INTO PRINCE ARTHUR ROAD, LEFT INTO LANSDOWNE ROAD, RIGHT INTO FIR STREET TO TAXI RANK IN CLAREMONT AND RETURN. OP.8244638. (2) BABRIUS CC ID NO 893812823. (3) DISTRICT: CAPE TOWN. POSTAL ADDRESS: P.O. BOX 315, MUIZENBERG, 7950. (4) NEW APPLICATION. (5) 1 X 6 PASSENGERS. (6) THE CONVEYANCE OF TOURISTS. (7) AUTHORITY: TOURIST SERVICE _____ 1. FROM POINTS WITHIN THE WESTERN CAPE TO POINTS WITHIN THE WESTERN CAPE AND RETURN. 2. FROM POINTS WITHIN THE WESTERN CAPE TO POINTS WITHIN THE EASTERN CAPE, NORTHERN CAPE, KWA ZULU NATAL AND GAUTENG AND RETURN. OP.8244735. (2) PALMER NASSAURIDIEN N ID NO 6112275035084. (3) DISTRICT: CAPE TOWN. POSTAL ADDRESS: 69 LIBRA ROAD, SURREY ESTATE, ATHLONE, 7764. (4) NEW APPLICATION. (5) 1 X 15 PASSENGERS. (6) THE CONVEYANCE OF TAXI PASSENGERS. (7) AUTHORITY: OP.8244738. (2) ARENDSE IVAN ELLWOOD IE ID NO 6401305224085. (3) DISTRICT: MALMESBURY. POSTAL ADDRESS: POSBUS 40, KALBASKRAAL, MALMESBURY, 7302. (4) NEW APPLICATION. (5) 1 X 13 PASSENGERS. (6) THE CONVEYANCE OF TAXI PASSENGERS. (7) AUTHORITY: I3 KALBASKRAAL - MALMESBURY ------VANAF KALBASKRAAL STASIE, LINKS IN HOOFSTRAAT. REGS AF IN ESSENHOUTSTRAAT

No. 35418 55

REGS IN EIKEHOUT STRAAT, REGS IN DENNEHOUTSTRAAT EN BEWEEG AF LINKS IN ESSENHOUTSTRAAT, LINKS IN BLOEKOMSTRAAT, LINKS IN HOOFWEG. LINKS IN SANDSTRAAT AF TOT IN RIVIERSTRAAT, REGS BY TORTELDUIFSTRAAT, REGS IN KRAANSVOELSTRAAT, LINKS IN KOKEWIETSTRAAT, REGS IN KRAANSVOELSTRAAT, LINKS IN PIKKEWYNSTRAAT, LINKS IN RIVIERSTRAAT OP TOT IN HOOFWEG, LINKS IN HOOFWEG, DRAAI REGS OOR SPOORLYN IN FRAAMSLAAN, REGS IN SKOOLSTRAAT, REGS IN FRAAMS, OM DIE DRAAI VERBY O J ERASMUS PRIMER TOT IN SPOORWEGBUURT. DRAAI TERUG UIT SPOORWEGBUURT VERBY O J ERASMUS. LINKS IN SPOORWEG LYN KAMP. TERUG UIT LYNKAMP LINKS IN FRAAMSLAAN, AF TOT BY SPOORWEG EN PAD KRUISING, REGS IN HOOFWEG WAT VERANDER IN OU KAAPSEWEG, VIA ABBOTSDALE NA MALMESBURY, LINKS R302, LINKS IN BOKOMOWEG, LINKS IN BY TAXI RANK (STAANPLEK). VANAF TAXI RANK LINKS IN BOKOMOWEG, LINKS NA N7 SNELWEG, OP N7 SNELWEG VIA ABBOTSDALE NA KALBASKRAAL, LINKS BY KRUISING VAN KALBASKRAAL EN DASSENBERG BEWEEG AF MET GRONDPAD OOR ENKEL VOERTUIGBRUG TOT PAD VERANDER IN RIVIERSTRAAT TOT BY HOOFWEG, REGS IN HOOFWEG, LINKS BY KALBASKRAALSTASIE. I4 KALBASKRAAL - FISANTEKRAAL (TYDSTROOM) _____ VANAF KALBASKRAAL STASIE LINKS IN HOOFWEG IN OU KAAPSEWEG, LINKS IN R304 NA KLIPHEUWEL, REGS IN R302 TOT REGS BY TYDSTROOM (FISANTEKRAAL) EN TERUG NA KALBASKRAAL. I5 KALBASKRAAL - GOLDEN GROVE ATLANTIS _____ VANAF KALBASKRAAL STASIE, REGS IN HOOFWEG, LINKS IN RIVIERSTRAAT TOT BY Ν7 SNELWEG AANSLUITING, LINKS OP N7 SNELWEG, LINKS BY GOLDEN GROVE, EN TERUG NA KALBASKRAAL. KALBASKRAAL - CHATSWORTH - DASSENBERG _____ VANAF KALBASKRAAL STASIE REGS IN HOOFWEG, LINKS IN RIVIERSTRAAT TOT BY N7 KRUISING OOR KRUISING IN NA CHATSWORTH LINKS OP NA CHATSWORTH REGS IN BY REDNORSTRAAT LINKS IN HOOFSTRAAT LINKS IN DASSENBERG REGS IN BLOEMSTRAAT ΕN HELE DASSENBERG AREA TERUG NA N7 KRUISING LINKS MET N7 SNELWEG NA MALMESBURY IN BOKOMOWEG REGS BY KALBASKRAAL - DASSENBERG TAXI RANK LINKS ΤN BOKOMOWEG EN TERUG OOR DIESELFDE ROETE. CHARTER SERVICE _____ PICK UP POINTS WITHIN RADIUS OF 5 KM FROM PLACE OF BUSINESS TO PLACES IN WESTERN CAPE AND RETURN. OP.8244963. (2) MBANJWA MSHIKASHIKA ZELULE MZ ID NO 7011035834084. (3) DISTRICT: STRAND. POSTAL ADDRESS: P O BOX 1372, SOMERSET WEST, 7129 C/O C.A.T.A LWANDLE P O BOX 3767, SOMERSET WEST, 7129. (4) ADDITIONAL AUTHORITY, PERMIT NO. 1527371/10 FROM MBANJWA MSHIKASHIKA ZELULE MZ (15 X PASSENGERS, DISTRICT: STRAND). (5) 1 X 15 PASSENGERS. (6) THE CONVEYANCE OF TAXI PASSENGERS. (7) AUTHORITY: Permit No. 1527371/10 41 - LWANDLE - SOMERSET WEST _____ FROM LWANDLE LEFT INTO N2, ALONG N2, RIGHT INTO VICTORIA ROAD, RIGHT INTO ANDRIES PRETORIUS STREET, LEFT INTO CHURCH STREET TO TAXI RANK AT O K BAZAARS SOMERSET WEST AND RETURN ALONG THE SAME ROUTE.

42 - LWANDLE - GRABOUW

_____ FROM LWANDLE RIGHT INTO N2, ALONG N2 TO GRABOUW, LEFT INTO OU KAAPSEWEG, INTO MAIN ROAD, LEFT INTO TAXI RANK AT THE PLAIN GRABOUW AND RETURN ALONG THE SAME ROUTE SUBJECT TO THE CONDITION THAT PASSENGERS ARE ONLY DROPPED-OFF IN GRABOUW. 43 - LWANDLE - KHAYELITSHA _____ FROM LWANDLE LEFT INTO N2, ALONG N2, RIGHT INTO VICTORIA STREET, RIGHT INTO ANDRIES PRETORIUS STREET, LEFT INTO CHURCH STREET TO O K BAZAARS SOMERSET WEST AND RETURN VIA THE SAME ROUTE TO THE N2, RIGHT INTO N2, LEFT INTO BADEN POWEL DRIVE, RIGHT INTO BONGO DRIVE TO KHAYELITSHA AND RETURN SUBJECT TO THE CONDITION THAT NO PASSENGERS ARE DROPPED-OFF IN BADEN POWELL DRIVE. 340 - LWANDLE - GORDONS BAY _____ FROM TAXI RANK IN LWANDLE LEFT INTO VULINDLELA STREET, RIGHT INTO BROADLANDS ROAD, LEFT INTO GORDONS BAY ROAD, ALONG GORDONS BAY ROAD TO FISHERIES GORDONS BAY AND RETURN AS FOLLOWS: LEFT INTO SIR LOWRY'S PASS ROAD, LEFT INTO N2, LEFT INTO VULINDLELA STREET TO LWANDLE TAXI RANK. 480 - LWANDLE - STRAND _____ VANAF TAXI STAANPLEK TE LWANDLE, REGS IN BROADLANDSWEG, REGS IN ELFDESTRAAT, LINKS IN ONVERWACHTSTRAAT, REGS IN GORDONSBAAIWEG, REGS IN HOOFWEG STRAND TOT BY STRAND SPOORWEGSTASIE STRAND EN TERUG OOR DIESELFDE ROETE. D23 - LWANDLE - GORDONSBAAI _____ VANAF TAXI STAANPLEK TE LWANDLE, REGS IN BROADLANDSWEG, LINKS IN GORDONSBAAIWEG, LANGS GORDONSBAAIWEG TOT BY SPAR SUPERMARK GORDONSBAAI EN TERUG OOR DIESELFDE ROETE. F47 - LWANDLE - LOURENSFORD PLAAS SOMERSET WES _____ VANAF TAXI STAANPLEK TE LWANDLE, LINKS OP N2, LINKS BY AFRIT BY TOYOTA GARAGE, LINKS IN HOOFWEG STRAND, VERBY MEDI CITY, REGS IN GORDONSTRAAT SOMERSET WES, LINKS IN HILLCREST STRAAT, REGS IN LOURENSWEG TOT BY LOURENSFORD PLAAS SOMERSET WES EN TERUG OOR DIESELFDE ROETE. N25 LWANDLE - MOUNT FLETCHER -------FROM LWANDLE TAXI RANK VIA N1 DIRECTION WORCESTER, LAINGSBURG, BEAUFORT WEST TURN RIGHT INTO R61 CARRY ON TO GRAAF REINETT UP TO MIDDELBURG THEN ΤO STEYNSBURG THROUGH TO MOLTENO TO DORDRECHT CARRY ON TO INDWE THROUGH TO ELLIOTT UP TO MACLAIR AND UP TO MOUNT FLETCHER AND RETURN ALONG THE SAME ROUTE. G31 LWANDLE - UMTATA _____ VANAF HUURMOTOR STAANPLEK TE LWANDLE, LINKS OP DIE N2, REGS IN R44 DEUR STELLENBOSCH, REGS OP DIE N1 VERBY PAARL, WORCESTER, TOUWSRIVIER, LAINGSBURG TOT BY BEAUFORT WES, IN BEAUFORT-WES REGS IN R61, LANGS R61 TOT BY ABERDEEN, LINKS OP R57, LANGS R57 TOT BY GRAAFF-RIENET, REGS IN DIE R61 TOT BY CRADOCK, LANGS R61 TOT BY TARKASTAD, QUEENSTOWN TOT BY UMTATA, IN HOOFSTRAAT NA TAXI STAANPLEK TE UMTATA EN TERUG OP DIESELFDE ROETE. F65 LWANDLE - SOMERSET WEST VIA MEDI CITY _____

VANAF TAXI STAANPLEK TE LWANDLE, LINKS OP N2, LINKS BY AFRIT BY TOYOTA GARAGE, LINKS IN HOOFWEG STRANG, VERBY MEDI CITY, LINKS IN ANDRIES PRETORIUSSTRAAT, REGS IN KERKSTRAAT TOT BY TAXI STAANPLEK TE SHOPRITE SOMERSET - WES EN TERUG OOR DIESELFDE ROETE. L85 LWANDLE - SOMERSET WES VIA DENNEGEUR _____ VANAF LWANDLE DRAAI REGS IN VULINDLELA STRAAT TOT BY N2, GAAN AFRIT REGUIT AAN OOR N2 IN AFRIT WAT LEI TOT BY DENNEGEUR WOONGEBIED. VANAF DENNEGEUR DRAAI REGS ON N2, DRAAI WEER REGS VICTORIA STRAAT, WEER REGS IN ANDRIES PRETORIUS STRAAT WEER LINKS IN KERKSTRAAT TOT BY SHOPRITE EN KEER TERUG NΑ LWANDLE OP DIESELFDE ROETE. M46 LWANDLE - SOMERSET WES MALL _____ VANAF HUURMOTORSTAANPLEK TE LWANDLE DRAAI LINKS OP DIE N2, DRAAI WEER LINKS IN R44 TOT SOMERSET WES MALL TAXI RANK EN TERUG. O22 LWANDLE - HELDERBERG (HELDERVUE) ------FROM LWANDLE TAXI RANK RIGHT INTO VULINDELA ROAD, LEFT INTO N2, CARRY ON RIGHT INTO VICTORIA STREET, LEFT INTO ANDRIES PRETORIUS STREET RIGHT INTO CORONATION LANE, LEFT INTO MAIN ROAD, RIGHT INTO OLD STELLENBOSCH ROAD, RIGHT INTO HELDERBERG COLLEGE ROAD AND LEFT INTO IRENE AVENUE/HAREWOOD AVENUE, RIGHT INTO BEAULLES CR. LEFT INTO BAKKERS KLOOF, LEFT INTO RIESLING STREET, LEFT TO STEYNSRUS ROAD, RIGHT TO ABLIA STREET, LEFT TO MAIN ROAD, RIGHT TO R44 LEFT INTO N2, RIGHT INTO VULINDELA ROAD, LEFT INTO NONQUBELA STREET, TO TAXI RANK IN NOXOLO STREET AND RETURN ALONG THE SAME ROUTE. ADDITIONAL AUTHORITY _____ N20 LWANDLE - ALICE _____ FROM LWANDLE VIA R44 TO N1 PASSED WORCESTER, LAINGSBURG, BEAUFORT WEST, GRAAF REINET, PEARSTON, SOMERSET EAST, COOKHOUSE, ADELAIDE, FORT BEAUFORT TO ALICE AND RETURN ALONG THE SAME ROUTE. 594 LWANDLE - TSOLO _____ FROM TAXI RANK AT LWANDLE LEFT ON TO THE N2 RIGHT INTO THE R44 THROUGH STELLENBOSCH WITH THE R44 RIGHT ONTO THE N1 ALONG THE N1 PASS PAARL, WORCESTER, TOUWSRIVER, LAINGSBURG, BEAUFORT WEST TILL RICHMOND RIGHT ONTO THE R398 TILL MIDDLEBURG INTO MIDDLEBURG ON THE R56 TILL STEYNSBURG THROUGH MOLTENO, DODRECHT, INDWE, ELLIOT TILL R396 ALONG R396 THROUGH MACLEAR TO TSOLO AND RETRUN ALONG THE SAME ROUTE. J49 LWANDLE - DURBAN _____ FROM LWANDLE VIA N1, WORCESTER, LAINGSBURG, BEAUFORT WEST, GRAAFF-REINET, MIDDELBURG, STEYNSBURG, MOLTENO, DORDRECHT, ELLIOT, INDWE, MACLEAR, TSOLO, MOUNT FRERE, KOKSTAD, PIETERMARITZBURG TO DURBAN AND RETURN. M58 LWANDLE - IDUTYWA _____ FROM LWANDLE VIA N2-GRABOUW, BOTRIVIER, CALEDON, RIVIERSONDEREND, SWELLENDAM, HEIDELBERG ALBERTINIA, MOSSELBAAI, GEORGE, KNYSNA, PLETTENBERGBAAI, PORT ELIZABETH, GRAHAMSTAD, KING WILLIAMSTOWN, EAST LONDON, BUTTERWORTH TO IDUTYWA. DROP OFF ONLY. N39 LWANDLE - COFIMVABA

FROM LWANDLE VIA N1 PASSED WORCESTER, LAINGSBURG, BEAUFORT WEST, GRAAFF REINET, CRADOCK, QUEENSTOWN, TO COFIMVABA AND RETURN ALONG THE SAME ROUTE. N38 LWANDLE - EAST LONDON _____ FROM LWANDLE VIA N1, PASSED WORCESTER, LAINGSBURG, BEAUFORT WEST, GRAAFF REINET, PEARSTON, COOKHOUSE, SOMERSET EAST, ADELAIDE, FORT BEAUFORT, ALICE, KING WILLIAMS TOWN, TO EAST LONDON AND RETURN ALONG THE SAME ROUTE. G36 LWANDLE - KING WILLIAMSTOWN VANAF LWANDLE, LINKS IN N2, LANGS N2 TOT BY R310 BRUG, REGS IN R310, LANGS R310, REGS IN KLIPHEUWEL PAD, REGS IN N1, LANGS N1 TOT BY BEAUFORL-WES, REGS IN R61 TOT BY CRADOCK, IN R63 TOT BY TAXI STAANPLEK TE KING WILLIAMSTOWN EN TERUG OOR DIESELFDE ROETE. L87 LWANDLE - SANDVLEI _____ VANAF LWANDLE TAXI RANK DRAAI LINKS OP DIE N2, DRAAI WEER LINKS IN MACASSARWEG BY FIRGROVE BRUG TOT BY SANDVLEI PLAKKERSKAMP EN WOONGEBIED ΕN TERUG OP DIESELFDE ROETE (SLEGS AFLAAI). L86 LWANDLE - HELDERVUE (SOMERSET WES) _____ VANAF LWANDLE TAXI RANK DRAAI LINKS OP DIE N2, DRAAI WEER LINKS BY TOYOTA GARAGE OP N2, DRAAI WEER LINKS IN HOOFWEG, STRAND, VERBY MEDI CITY WAT LOOP IN HOOFWEG, SOMERSET WES DRAAI WEER REGS BY LINKS GARAGE IN OU STELLENBOSCHWEG TOT BY HELDERVUE WOONGEBIED EN KEER TERUG VIA R44, DRAAI LINKS IN N2 WEER REGS IN VULINDLELA STRAAT TOT BY LWANDLE TAXI RANK. L88 LWANDLE - SOMERSET MALL VIA NOMZAMO -----VANAF LWANDLE TAXI RANK DRAAI REGS IN NXGOLO STRAAT, DRAAI WEER REGS IN MICHAEL STRAAT, DRAAI WEER REGS IN SIMON STRAAT, NOMZAMO DRAAI WEER LINKS OP DIE N2, DRAAI WEER IN R44, SOMERSET WES TOT BY SOMERSET WES MALL EN KEER TERUG OP DIESELFDE ROETE NA LWANDLE TAXI RANK. 406 LWANDLE - SOMERSET WEST RAILWAY STATION _____ FROM TAXI RANK IN LWANDLE, RIGHT INTO VULINDLELA STREET, ALONG VULINDLELA STREET, LEFT INTO N2, RIGHT INTO VICTORIA STREET, LEFT INTO SARGENT STREET, RIGHT INTO OAK STREET, LEFT INTO SPYKER STREET, RIGHT INTO SOMERSET RATLWAY STATION SOMERSET WEST AND RETURN ALONG THE SAME ROUTE. LWANDLE - JOHANNESBURG _____ FROM LWANDLE TAXI RANK, RIGHT TO VULINDLELA ROAD, LEFT INTO N2, CARRY WITH THE R44, STELLENBOSCH, PAARL, N1, WORCESTER, DEDOORNS, TOUWSRIVER, R56, LAINGSBURG R61, THREE SISTERS, RICHMOND, HANOVER, COLESBURG, SPRINGFONTEIN, EDENBURG, BLOEMFONTEIN, R64, KROONSTAD CARRY ON TO JOHANNESBURG TO NOORD TAXI RANK AND DROP OFF. LWANDLE - JOHANNESBURG -------

FROM LWANDLE TAXI RANK, RIGHT TO VULINDLELA RAOD, LEFT TO N2, R44, STELLENBOSCH , PAARL, N1, WORCESTER, LAINGSBURG, BEAUFORT WEST, THREE SISTERS, N12, VICTORIA WEST, HOPETOWN, KIMBERLY, CHRISTIANA, KLERKSDORP, PORTCHESTROOM, SOWETO TO JOHANNESBURG TO NOORD TAXI RANK AND DROP OFF. LWANDLE - STELLENBOSCH _____ FROM LWANDLE TAXI RANK RIGHT TO VULINDLELA ROAD, LEFT TO N2, CARRY ON WITH THE N2, THEN RIGHT TO THE R44, CARRY ON WITH THE R44 TO STELLENBOSCH THEN LEFT TO DA GAMA ROAD, RIGHT TO STELLENBOSCH RAILWAY STATION. DROP OFF ONLY OP.8245211. (2) MGINQGI TEMBILIZWE T ID NO 6308105935085. (3) DISTRICT: WYNBERG. POSTAL ADDRESS: 17 SUSSEY HEIGHTS, OTTERY ROAD, WYNBERG, 7784 C/O CODETA - KHAYELITSHA CODETA KUWAIT RANK; SOLOMON, TSHUKU AVE; TRUST FUND OFFICE, SITE C; KHAYELITSHA, 7784. (4) ADDITIONAL AUTHORITY, PERMIT NO. 1789300/2 FROM MGINQGI TEMBILIZWE T (14 X PASSENGERS, DISTRICT: WYNBERG). (5) 1 X 14 PASSENGERS. (6) THE CONVEYANCE OF TAXI PASSENGERS. (7) AUTHORITY: Permit No. 1789300/2 611 KHAYELITSHA - SOMERSET WEST *************************** FROM THE TAXI RANK IN KHAYELITSHA, LEFT INTO BADEN POWELL DRIVE, ALONG BADEN POWELL DRIVE, RIGHT ONTO N2, ALONG N2, LEFT INTO VICTORIA ROAD SOMERSET WEST, RIGHT INTO ANDRIES PRETORUIS STREET TO TAXI RANK AT O K BAZAARS IN SOMERSET WEST AND RETURN ALONG THE SAME ROUTE SUBJECT TO THE FOLLOWING CONDITIONS: NO PASSENGERS ARE LOADED AT SOMERSET WEST AND THAT NO RANKING TAKES PLACE IN SOMERSET WEST. D98 KHAYELITSHA - GRABOUW ***** FROM TAXI RANK IN SITE C KHAYELITSHA, INTO HOZA STREET, LEFT INTO LANSDOWNE ROAD EXT, LEFT INTO BADEN POWELL DRIVE, RIGHT ONTO N2, ALONG N2, LEFT INTO OU KAAPSE ROAD GRABOUW, INTO MAIN ROAD TO TAXI RANK AT THE PLAIN GRABOUW AND RETURN ALONG THE SAME ROUTE SUBJECT TO THE CONDITION THAT NO PASSENGERS ARE PICKED UP AFTER LEAVING KHAYELITSH ON THE FORWARD JOURNEY AND ON THE RETURN JOURNEY NO PASSENGERS ARE DROPPED OFF BEFORE REACHING KHAYELITSHA. KHAYELITSHA - STELLENBOSCH P26 FROM KHAYELITSHA TAXI RANK INTO BADEN POWEL DRIVE ALONG POWEL DRIVE RIGHT INTO ANNADALE ROAD LEFT ONTO BOULEVARD ROAD R44 ALONG BOULEVARD R44 RIGHT INTO DORP STREET TO TAXI RANK IN STELLENBOSCH AND RETURN ALONG THE SAME ROUTE. P27 KHAYELITSHA - STELLENBOSCH ***** FROM KHAYELITSHA TAXI RANK INTO BADEN POWEL DRIVE ALONG BADEN POWEL RIGHT INTO ADAMS TAS ROAD ALONG ADAMS TAS ROAD RIGHT INTO DORP STREET TO TAXI RANK IN STELLENBOSCH AND RETURN ALONG THE SAME ROUTE. S18 - KHAYELITSHA - STELLENBOSCH ****************************** FROM KHAYELITSHA TAXI RANK LEFT TO BADEN POWELL DRIVE, RIGHT TO ADAM TAS ROAD, RIGHT TO MERRIMAN STREET, RIGHT TO BIRD STREET INTO MUEL STREET, LEFT TO PIET RETIEF STREET, RIGHT INTO VREDE STREET AND LEFT INTO KOCH STREET, RIGHT INTO VAN REED STREET, LEFT INTO R44 AND RIGHT INTO ANNANDALE ROAD

JOINING BADEN POWELL THEN RETURN TO KHAYELITSHA. THE OPERATING LICENCE IS ISSUED SUBJECT TO THE FOLLOWING CONDITIONS: STELLENBOSCH MUNI CONDITION _____ ON THE FORWARD JOURNEY (FROM KHAYELITSHA), NO PASSENGERS MAY BE LOADED AFTER THE VEHICLE ENTERS THE STELLENBOSCH MUNICIPAL BOUNDARIES. ON THE RETURN JOURNEY (FROM STELLENBOSCH), NO PASSENGERS MAY BE SET DOWN WITHIN THE STELLENBOSCH MUNICIPAL BOUNDARIES. UNDER NO CIRCUMSTANCES MAY A PASSENGER BE LOADED IF BOTH THE ORIGIN (PICK-UP) AND DESTINATION (DROP-OFF) POINT OF SUCH A PASSENGER FALL WITHIN THE STELLENBOSCH MUNICIPAL BOUNDARIES. FAILURE TO ADHERE TO THIS CONDITION WILL LEAD TO THE CANCELLATION OF THE OPERATING LICENCE IN TERMS OF SECTION 79 OF THE NLTA. E79 KUWAIT - HARARE ****** FROM TAXI RANK IN SITE C KUWAIT, LEFT INTO SOLOMON TSHUKU STREET, LEFT TNTO MAPHONGWANA AVENUE, RIGHT INTO LANSDOWNE ROAD, INTO LUZUKO AND DRIFTSAND, INTO OLD FAURE ROAD, BACK INTO LANSDOWNE ROAD, RIGHT INTO MEW WAY, LEFT INTO PAMA ROAD, RIGHT INTO KUSANA ROAD, INTO MAKABENI ROAD, LEFT INTO SPINE ROAD, LEFT INTO NTLAZANE ROAD, RIGHT INTO STEVE BIKO ROAD, LEFT INTO BUKWAYO ROAD, RIGHT INTO NCUMO ROAD, RIGHT INTO FUNZA STREET, INTO KUYASA INTO WALTER SISULU ROAD, INTO MAKAYA OSCAR MPETHA, INTO TAMBO ROAD, INTO BATANDWA NDONDO ROAD TO HARARE AND RETURN ALONG THE SAME ROUTE. E80 - KUWAIT - MAKAYA FROM TAXI RANK IN SITE C KUWAIT, LEFT INTO SOLOMON TSHUKU STREET, LEFT INTO MAPHONGWANA AVEN, RIGHT INTO LANSDOWNE ROAD, INTO LUZUKO AND DRIFTSAND, INTO OLD FAURE ROAD, BACK INTO LANSDOWNE ROAD, RIGHT INTO MEW WAY, LEFT INTO PAMA ROAD, RIGHT INTO KUSANA ROAD, RIGHT INTO MAKABENI ROAD, LEFT TNTO SPINE ROAD, INTO LWANDLE DRIVE, INTO ALBERTINA SISULU, INTO MONGEZI ROAD, INTO LAWULO, RIGHT INTO LANSDOWNE ROAD, INTO TUTU AVE, RIGHT INTO LINDELA ROAD TO MAKAZA AND RETURN ALONG THE SAME ROUTE. E81 - KUWAIT - MACASSAR FROMT AXI RANK IN SITE C KUWAIT, RIGHT INTO SOLOMON TSHUKU STREET, LEFT INTO LANSDOWNE ROAD, RIGHT INTO MEW WAY, LEFT INTO PAMA ROAD, LEFT INTO BONGA DRIVE (M45), INTO SULANI DRIVE, INTO NYATHI AVE, INTO LANSDOWNE ROAD, RIGHT INTO FUKUTHA ROAD, INTO CEKECHA ROAD TO MACASSAR AND RETURN ALONG THE SAME ROUTE. THE FOLLOWING CONDITIONS WILL BE IMPOSED ON THIS MINIBUS-TAXI OPERATING LICENCES IN TERMS OF SECTION 57(5) OF THE NLTA: A) THAT THE VEHICLE LINKED TO THE OPERATING LICENCE, WHILST IN A PUBLIC TRANSPORT FACILITY IS OPERATED IN ACCORDANCE WITH THE MANAGEMENT PRACTICES AND OR REGULATIONS THAT THE MUNICIPALITY HAS PUT IN PLACE AT THE FACILITY. B) THAT THE OPERATOR AT ALL TIMES ADHERES TO THE CODE OF CONDUCT AND MINIMUM STANDARD CONSTITUTION AS SPECIFIED BY THE OFFICE OF THE PROVINCIAL

TRANSPORT REGISTRAR. C) THAT THE SERVICE AUTHORIZED BY THE OPERATING LICENCE IS PROVIDED ON A DAILY BASIS. WHERE THE VEHICLE IS INOPERATIVE FOR A PERIOD OF MORE THAN Α WEEK, THE ONUS IS ON THE OPERATOR TO INFORM THE REGULATORY ENTITY AND THE OFFICE OF THE PROVINCIAL TRANSPORT REGISTRAR OF SUCH INACTIVITY. D) THAT THE SERVICE AUTHORIZED BY THE OPERATING LICENCE IS PROVIDED WITH Α VEHICLE THAT IS AT ALL TIMES COMPLIANT WITH THE CONDITIONS OF THE NATIONAL ROAD TRAFFIC ACT (93 OF 1996) AND THE NATIONAL LAND TRANSPORT ACT (ACT 5 OF 2009). E) THAT THE SERVICE AUTHORIZED BY THE OPERATING LICENCES IS AT ALL TIMES PROVIDED IN A MANNER THAT IS SAFE FOR PASSENGERS AND THAT PASSENGERS ARE ΑТ ALL TIMES TREATED WITH RESPECT AND DIGNITY. F) THAT PASSENGERS ARE NOT PICKED UP AT ANY OTHER MINIBUS-TAXI FACILITY OTHER THAN THOSE SPECIFIED IN THE OPERATING LICENCE. G) THAT PASSENGERS ARE NOT PICKED UP AT ANY OTHER MINIBUS-TAXI FACILITY OTHER THAN THOSE SPECIFIED IN THE OPERATING LICENCE. H) THAT THE OPERATOR ONLY PROVIDES MINIBUS-TAXI TYPE SERVICES ON THE ROUTE (S) AUTHORIZED BY THE OPERATING LICENCE SPECIFIED IN THE OPERATING LICENCE. I) THAT THE OPERATOR ONLY DISPLAYS THE LOGO OF THE ASSOCIATION HE OR SHE IS REGISTERED WITH. J) THE OPERATING LICENCE WILL BE SUMMARILY CANCELLED IN THE EVENT OF THE OPERATOR RESIGNING FROM THE ASSOCIATION WHO PROVIDED THE SUPPORT LETTER FOR THE GRANTING OF THE APPLICATION. K) IN THE EVENT OF THE OPERATOR BEING DEREGISTERED BY THE OFFICE OF THE PROVINCIAL TRANSPORT REGISTRAR, THE OPERATING LICENCE WILL BE CANCELLED IMMEDIATELY. L) THE OPERATOR MUST ENSURE THAT THE DRIVER OF THE VEHICLE SPECIFIED IN THE OPERATING LICENCE IS PROPERLY LICENCED AND HOLD THE REQUIRED PROFESSIONAL DRIVING PERMIT (PRDP). A) A DUPLICATE ORIGINAL OPERATING LICENCE MARKED "FOR THE FILE" HAS BEEN ISSUED FOR THE SAME VEHICLE. THE SERIAL NUMBER OF THIS FACE VALUE DOCUMENT IS 3443497. THIS DUPLICATE DOCUMENT MUST BE KEPT IN A SAFE PLACE BY THE OPERATOR (NOT IN THE VEHICLE) AND CANNOT BE USED TO PROVIDE ANY FORM OF PUBLIC TRANSPORT SERVICE. B) WHERE THE ORIGINAL OPERATING LICENCE "MARKED FOR THE VEHICLE" IS LOST OR DAMAGED, THE HOLDER MUST IMMEDIATELY APPLY FOR A DUPLICATE OPERATING LICENCE. THE DUPLICATE ORIGINAL OPERATING LICENCE MARKED "FOR THE FILE" MAY HOWEVER BE USED BY THE OPERATOR DURING COURT CASES TO SHOW THAT THE VEHICLE IS LINKED TO A VALID OPERATING LICENCE. C) WHERE THE DUPLICATE ORIGINAL OPERATING LICENCE MARKED "FOR THE FILE" TS USED TO PROVIDE A PUBLIC TRANSPORT SERVICE WITH A VEHICLE NOT SPECIFIED THEREIN (DIFFERENT REGISTRATION, CHASSIS OR ENGINE NUMBER), THE OPERATING LICENCE WILL BE SUMMARILY WITHDRAWN USING THE PROVISIONS OF SECTION 79 OF THE NATIONAL LAND TRANSPORT ACT (ACT NO.5 OF 2009). IN SUCH CASES, THE OPERATOR WILL HAVE TO SURRENDER BOTH ORIGINAL OPERATING LICENCES AS WELL

AS

DISTINGUISHING MARKS RELATING TO THE SERVICE. D) THE VEHICLE IDENTIFIED IN THIS OPERATING LICENCE IS REGISTERED IN THE NAME OF THE OPERATING LICENCE HOLDER. E) THE VEHICLE SPECIFIED IN THIS OPERATING LICENCE MUST EITHER BE REGISTERED IN THE NAME OF THE OPERATING LICENCE HOLDER OR THE HOLDER MUST BE REGISTERED AS THE OPERATOR OF THAT VEHICLE IN TERMS OF A VEHICLE LEASE AGREEMENT. WHERE SUCH A LEASE AGREEMENT IS TERMINATED PREMATURELY THE OPERATING LICENCE WILL BE SUSPENDED UNTIL A NEW VEHICLE IS PROCURED OR UNTIL A NEW LEASE AGREEMENT IS ENTERED INTO. ADDITIONAL ROUTES _____ E98.KHAYELITSHA - UMTATA _____ FROM THE TAXI RANK AT THE TREK GARAGE IN LANSDOWNE ROAD KHAYELITSHA, LEFT INTO MEW WAY, LEFT ONTO R300, ONTO N1, ALONG N1 TO BEAUFORT WEST, INTO DONKIN STREET, RIGHT INTO VOORTREKKER STREET, INTO R61, ALONG R61 TO ABERDEEN, LEFT ONTO R57 TO GRAAFF REINET, THEN ALONG THE R61 TO OUEENSTOWN, RIGHT INTO ROBERTSON ROAD, RIGHT INTO CALDERWOOD STREET TO TAXI RANK IN CALDERWOOD STREET QUEENSTOWN, INTO R61 TO TAXI RANK IN UMTATA AND RETURN ALONG THE SAME ROUTE. 060.KHAYELITSHA - MDANTSANE _____ FROM KHAYELITSHA LEFT INTO MEW WAY, LEFT ONTO R300, RIGHT ONTO N1 ALONG Ν1 TO BEAUFORT WEST RIGHT ONTO R61 TO ABERDEEN, RIGHT ONTO R63 TO KEISKAMMAHOEK, PROCEED ALONG R352 TO TANDALA, LEFT ONTO N2 TO KING WILLIAMS TOWN, RIGHT INTO WELLINGTON STREET TO TAXI RANK IN KING WILLIAMS TOWN, MDANTSANE AND RETURN THE SAME ROUTE. 061.KHAYELITSHA - MDANTSANE _____ FROM KHAYELITSHA LEFT INTO MEW WAY, RIGHT ONTO N2, PAST SOMERSET WEST, GRABOUW, CALEDON, SWELLENDAM, RIVERSDALE, GEORGE, KNYSNA, HUMANSDORP, PORT ELIZABETH, GRAHAMSTOWN TO FISH RIVER NEAR PEDDIE AND RAY TO KING WILLIAMS TOWN MDANTSANE AND RETURN THE SAME ROUTE. E97.KHAYELITSHA - MDANTSANE _____ FROM TAXI RANK AT THE TREK GARAGE IN KHAYELITSHA, INTO LANSDOWNE ROAD, LEFT INTO MEW WAY, RIGHT ONTO N2, ALONG N2 TO PORT ELIZABETH, INTO R72, ALONG R72 TO TAXI RANK IN MDANTSANE AND RETURN ALONG THE SAME ROUTE SUBJECT TO THE CONDITION THAT ON THE FORWARD JOURNEY NO PASSENGERS ARE PICKED -UP AFTER LEAVING KHAYELITSHA AND ON THE RETURN JOURNEY NO PASSENGERS ARE DROPPED-OFF BEFORE REACHING KHAYELITSHA. M51.KHAYELITSHA - MATATIELE _____ FROM TAXI RANK AT THE TREK GARAGE IN LANSDOWNE ROAD KHAYELITSHA, LEFT INTO MEW-WAY, LEFT ONTO R300, ONTO N1 ALONG N1 TO BEAUFORT WEST, INTO DONKIN STREET, RIGHT INTO VOORTREKKER STREET, INTO R61 TO ABERDEEN, LEFT ONTO R57 TO GRAAF REINET, LEFT ONTO N10 TO MIDDELBURG, LEFT ONTO R58 TO STEYNSBURG, MOLTENO, DORDRECHT, ELLIOT, INDWE, MACLAER, MOUNT FLETCHER STRAIGHT TO MATATIELE AND RETURN THE SAME ROUTE. E20.KHAYELITSHA - TSOLO

No. 35418 63

FROM TAXI RANK AT THE TREK GARAGE KHAYELITSHA, INTO LANSDOWNE ROAD, LEFT INTO MEW WAY, LEFT ONTO N2, ALONG N2, LEFT ONTO R300 TOWARDS N1, ONTO N1, ALONG N1 TO RICHMOND, RIGHT ONTO R398, ALONG R398 TO MIDDELBURG, ONTO R56, ALONG R56 TO INDWE, RIGHT ONTO R396, ALONG R396 TO TAXI RANK AT TSOLO AND RETURN ALONG THE SAME ROUTE. F61.KHAYELITSHA - TELLE BRIDGE ------FROM TAXI RANK AT TREK GARAGE IN LANSDOWNE ROAD KHAYELITSHA, LEFT INTO MEW WAY, LEFT ONTO N2, ALONG N2 TO R300, ONTO R300 TO N1, ONTO N1 TO COLESBERG, RIGHT ONTO R58 TO LADY GREY, RIGHT ONTO R393 TO STERKSPRUIT ONTO PALMIET AΤ TELLE BRIDGE AND RETURN ALONG THE SAME ROUTE. L80.KHAYELITSHA - WILLOWVALE _____ FROM TAXI RANK AT THE TREK GARAGE IN LANSDOWNE ROAD KHAYELITSHA, LEFT TNTO MEW WAY, LEFT ONTO R300, ONTO N1 ALONG N1 TO BEAUFORT WEST, INTO DONKIN STREET, RIGHT INTO VOORTREKKER STREET, INTO R61, ALONG R61 TO ABERDEEN, LEFT ONTO R57 TO GRAAFF REINET, THEN ALONG THE R61 TO QUEENSTOWN, COFIMVABA, TSOMO, NGQAMAKHWE, BUTTERWORTH, IDUTYWA STRAIGHT TO WILLOWVALE AND RETURN. 537.KHAYELITSHA - EAST LONDON _____ FROM THE TREK GARAGE IN LANSDOWNE ROAD KHAYELITSHA, LEFT INTO MEW WAY, LEFT ONTO N2, LEFT ONTO R300, ONTO N1, ALONG N1 UNTIL BEAUFORT WEST, RIGHT TNTO R61, ALONG R61 TOWARDS GRAAFF REINETTE, TURN RIGHT TO PORT ELIZABETH, THROUGH JANSENVILLE, SOMERSET EAST, ADELAIDE, FORT BEAUFORT, MADALA, ALICE, KING WILLIAMS TOWN TO EAST LONDON AND RETURN ALONG THE SAME ROUTE. C38.KHAYELITSHA - QUEENSTOWN FROM THE TAXI RANK AT THE TREK GARAGE IN LANSDOWNE ROAD KHAYELITSHA, LEFT INTO MEW WAY, LEFT ONTO R300, ONTO N1, ALONG N1 TO BEAUFORT WEST, INTO DONKIN STREET, RIGHT INTO VOORTREKKER STREET, INTO R61, ALONG R61 TO ABERDEEN, LEFT ONTO R57 TO GRAAFF REINET, THEN ALONG THE R61 TO QUEENSTOWN, RIGHT INTO ROBERTSON ROAD, RIGHT INTO CALDERWOOD STREET TO TAXI RANK IN CALDERWOOD STREET QUEENSTOWN AND RETURN ALONG THE SAME ROUTE. L79.KHAYELITSHA - LADY FRERE ------FROM TAXI RANK AT THE TREK GARAGE IN LANSDOWNE ROAD KHAYELITSHA, LEFT TNTO MEW WAY, LEFT ONTO R300, ONTO N1 ALONG N1 TO BEAUFORT WEST INTO DONKIN STREET, RIGHT INTO VOORTREKKER STREET, INTO R61, ALONG R61 TO ABERDEEN, LEFT ONTO R57 TO GRAAF REINET, THEN ALONG THE R61 TO QUEENSTOWN, STRAIGHT TO LADY FRERE AND RETURN THE SAME ROUTE. E9.KHAYELITSHA - EAST LONDON _____ FROM TAXI RANK AT THE TREK GARAGE IN KHAYELITSHA, INTO LANSDOWNE ROAD, LEFT

INTO MEW WAY, RIGHT ONTO N2, ALONG N2 TO KING WILLIAMSTOWN, ALONG N2 TO THE AMALINDA OFF-RAMP IN EAST LONDON, PROCEED ALONG THE OFF-RAMP TO THE STOP STREET, TURN RIGHT INTO VOORTREKKER ROAD AND PROCEED ALONG VOORTREKKER ROAD WHICH BECOMES AMALINDA MAIN ROAD TO THE FRERE HOSPITAL, TURN RIGHT INTO LENNOX ROAD AND PROCEED TO THE 4 WAY STOP AT THE ORIENTAL PLAZA, PROCEED ALONG MILNER ROAD TO THE STOP STREET, TURN RIGHT INTO ST. JOHN'S ROAD TO THE ROBOT, THEN TURN LEFT INTO NORTH WEST EXPRESS WAY, PROCEED ALONG NORTH WEST EXPRESS WAY WHICH BECOMES BUFFALO STREET, TURN INTO EAST LONDON TAXI CITY RANK AND RETURN. KHAYELITSHA - JOHNANNESBURG _____ FROM KHAYELITSHA INTO MEW WAY, RIGHT INTO N2 LEFT TO R300 ONTO N1 ALONG Ν1 TO LAINGSBURG, BEAUFORT WEST STRAIGHT INTO N1, THREE SISTER, TURN LEFT N12 VICTORIA WEST BRITSTOWN, HOPE TOWN, BLOEMHOF, KIMBERLEY, WARRENTON, HOPSTAD, VENTERSDORP, POTCHEFSTROOM, JOHANNESBURG AND RETURN. F55.KHAYELITSHA - KING WILLIAMSTOWN _____ FROM TAXI RANK AT THE TREK GARAGE IN KHAYELITSHA, INTO LANSDOWNE ROAD, LEFT INTO MEW WAY, RIGHT ONTO N2, ALONG N2 TO KING WILLIAMSTOWN AND RETURN ALONG THE SAME ROUTE. KHAYELITSHA - EAST LONDON _____ FROM KHAYELITSHA, LEFT ONTO R300, ONTO N1, ALONG N1, TO BEAUFORT WEST, RIGHT INTO R61 TOWARDS GRAAF REINET, PEASTON, THROUGH JANSENVILLE, SOMERSET, BISHO, MDANTSANE, EAST LONDON AND RETURN THE SAME ROUTE. OP.8245792. (2) SISWANA SYDNEY HOTYANA HS ID NO 6206265857083. (3) DISTRICT: WYNBERG. POSTAL ADDRESS: ZONE 20, ROOM 8, LANGA, 7455. (4) NEW APPLICATION. (5) 1 X 23 PASSENGERS. (6) THE CONVEYANCE OF OTHER. (7) AUTHORITY: CHARTER SERVICE _____ FROM PICK UP POINTS WITHIN A RADIUS OF 40 KM FROM THE PLACE OF BUSINESS ZONE 8 NO 20 LANGA TO THE POINTS WITHIN THE REPUBLIC OF SOUTH AFRICA AND RETURN. OP.8245829. (2) GOMBA NDELELE EDWARD AB ID NO 6406156019088. (3) DISTRICT: WYNBERG. POSTAL ADDRESS: 40562 TUTU AVENUE, MACASSAR, KHAYELITSHA, 7784 C/O CODETA - KHAYELITSHA CODETA KUWAIT RANK; SOLOMON, TSHUKU AVE; TRUST FUND OFFICE, SITE C; KHAYELITSHA, 7784. (4) ADDITIONAL AUTHORITY, PERMIT NO. 1509075/10 FROM GOMBA NDELELE EDWARD AB (14 $\rm X$ PASSENGERS, DISTRICT: WYNBERG). (5) 1 X 14 PASSENGERS. (6) THE CONVEYANCE OF TAXI PASSENGERS. (7) AUTHORITY: Permit No. 1509075/10 E79 - KUWAIT - HARARE ***** FROM TAXI RANK IN SITE C KUWAIT, LEFT INTO SOLOMON TSHUKU STREET, LEFT TNTO MAPHONGWANA AVE, RIGHT INTO LANSDOWNE ROAD, INTO LUZUKO AND DRIFTSAND, INTO OLD FAURE ROAD, BACK INTO LANSDOWNE ROAD, RIGHT INTO MEW WAY, LEFT INTO

PAMA ROAD, RIGHT INTO KUSANA ROAD, RIGHT INTO MAKABENI ROAD, LEFT INTO SPINE ROAD, LEFT INTO NTLAZANE ROAD, RIGHT INTO STEVE BIKO ROAD, LEFT INTO BUKWAYO ROAD, RIGHT INTO NCUMO ROAD, RIGHT INTO FUNZA STREET, INTO KUYASA, INTO WALTER SISULU ROAD, INTO MAKAYA OSCAR MPETHA, INTO TAMBO ROAD, INTO BATANDWA NDONDO ROAD TO HARARE AND RETURN ALONG THE SAME ROUTE. E80 - KUWAIT - MAKAZA ****** FROM TAXI RANK IN SITE C KUWAIT, LEFT INTO SOLOMON TSHUKU STREET, LEFT INTO MAPHONGWANA AVE, RIGHT INTO LANSDOWNE ROAD, INTO LUZUKO AND DRIFTSAND, INTO OLD FAURE ROAD, BACK INTO LANSDOWNE ROAD, RIGHT INTO MEW WAY, LEFT INTO PAMA ROAD, RIGHT INTO KUSANA ROAD, RIGHT INTO MAKABENI ROAD, LEFT INTO SPINE ROAD, INTO LWANDLE DRIVE, INTO ALBERTINA SISULU, INTO MONGEZI ROAD, INTO LAWULO, RIGHT INTO LANSDOWNE ROAD, INTO TUTU AVE, RIGHT INTO LINDELA ROAD TO MAKAZA AND RETURN ALONG THE SAME ROUTE. E81 - KUWAIT - MACASSAR FROM TAXI RANK IN SITE C KUWAIT, RIGHT INTO SOLOMON TSHUKU STREET, LEFT INTO LANSDOWNE ROAD, RIGHT INTO MEW WAY, LEFT INTO PAMA ROAD, LEFT INTO BONGA DRIVE (M45), INTO SULANI DRIVE, INTO NYATHI AVE, INTO LANSDOWNE ROAD, RIGHT INTO FUKUTHA ROAD, INTO CEKECHA ROAD TO MACASSAR AND RETURN ALONG THE SAME ROUTE. E10 - KHAYELITSHA - ELSIES RIVER ***** FROM TAXI RANK IN KHAYELITSHA, INTO HOZA AVE, INTO LANSDOWNE ROAD, LEFT INTO TUNGWANE ROAD, LEFT ONTO N2, ALONG N2, ONTO BORCHARDS QUARRY OFF-RAMP. RIGHT INTO MODDERDAM ROAD, LEFT INTO 35TH STREET WHICH BECOMES VAN RIEBEECK ROAD, LEFT INTO EPPING AVE, OVER 21ST AVE, INTO CONSANI ROAD TO TAXI RANK AΤ ELSIES RIVER TERMINUS AND RETURN ALONG THE SAME ROUTE. E11 - KHAYELITSHA - PAROW RAILWAY STATION PAROW FROM TAXI RANK IN KHAYELITSHA, INTO HOZA AVE, INTO LANSDOWNE ROAD, LEFT INTO TUNGWANE ROAD, LEFT ONTO N2, ALONG N2, ONTO BORCHARDS QUARRY OFF-RAMP, RIGHT INTO MODDERDAM ROAD, LEFT INTO 35TH STREET WHICH BECOMES VAN RIEBEECK ROAD, LEFT INTO EPPING AVE, OVER 21ST AVE, INTO CONSANI ROAD TO TAXI RANK AT ELSIES RIVER TERMINUS, RIGHT INTO HALT ROAD, RIGHT INTO VOORTREKKER ROAD, RIGHT INTO JAN VAN RIEBEECK ROAD, LEFT INTO ALEXANDER ROAD, RIGHT INTO STEENBRAS STREET, LEFT INTO CLOETE STREET TO PAROW RAILWAY STATION PAROW AND RETURN AS FOLLOWS: INTO CLOETE STREET, RIGHT INTO STEENBRAS STREET, LEFT INTO ALEXANDER ROAD. LEFT INTO JAN VAN RIEBEECK ROAD WHICH BECOMES 35TH STREET, RIGHT INTO MODDERDAM ROAD, LEFT INTO BORCHARDS QUARRY ROAD, LEFT ONTO N2, ALONG N2, LEFT AT MEW WAY OFF-RAMP, RIGHT INTO MEW WAY, RIGHT INTO LANSDOWNE ROAD, RIGHT INTO HOZA AVE TO TAXI RANK IN KHAYELITSHA. E12 - KHAYELITSHA - TYGERBERG RAILWAY STATION PAROW FROM TAXI RANK IN KHAYELITSHA, INTO HOZA AVE, INTO LANSDOWNE ROAD, LEFT

INTO TUNGWANE ROAD, LEFT ONTO N2, ALONG N2, ONTO BORCHARDS QUARRY OFF-RAMP, RIGHT INTO MODDERDAM ROAD, LEFT INTO 35TH STREET WHICH BECOMES VAN RIEBEECK ROAD, LEFT INTO EPPING AVE, OVER 21ST AVE, INTO CONSANI ROAD TO TAXI RANK AT ELSIES RIVER TERMINUS, RIGHT INTO HALT ROAD, RIGHT INTO VOORTREKKER ROAD, RIGHT INTO JAN VAN RIEBEECK ROAD, LEFT INTO ALEXANDER ROAD, RIGHT INTO STEENBRAS STREET, LEFT INTO CLOETE STREET TO PAROW RAILWAY STATION PAROW, LEFT INTO PICTON STREET, INTO PAROW STREET, RIGHT INTO JEAN SIMONS STREET TOWARDS SANLAM CENTRE, LINK UP WITH RAILWAY STREET TO DROP-OFF ONLY, THROUGH SANLAM CENTRE PARKING AREA, LEFT INTO DE LA REY STREET, LEFT INTO FRANSIE VAN ZYL DRIVE, LEFT INTO TYGERBERG HOSPITAL TO DROP-OFF ONLY, LEFT INTO FRANSIE VAN ZYL DRIVE, LEFT INTO INDUSTRIAL RING ROAD, LEFT INTO STELLENBERG ROAD, RIGHT INTO RADNOR STREET TO PEP STORES HEAD OFFICE, LEFT INTO DE LA REY ROAD, RIGHT INTO MODDERDAM ROAD, LEFT INTO BORCHARDS QUARRY ROAD, LEFT ONTO N2, ALONG N2, LEFT AT MEW WAY OFF-RAMP, RIGHT INTO MEW WAY, RIGHT INTO LANSDOWNE ROAD, RIGHT INTO HOZA AE TO TAXI RANK IN KHAYELITSHA K58 KHAYELITSHA - MONTE VISTA AND EDGEMEAD _____ FROM SITE C TAXI RANK INTO SOLOMON TSHUKU AVENUE TURN LEFT TO LANSDOWNE ROAD, LEFT INTO TUNGWANE ROAD LEFT INTO N2, ALONG N2, ONTO BORCHARDS QUARRY OFF RAMP INTO MODDERDAM ROAD, LEFT ONTO 35TH STREET WHICH BECOMES VAN RIEBEECK ROAD, LEFT INTO EPPING AVENUE, OVER 21ST AVENUE INTO CONSAI ROAD ΤO TAXI RANK AT ELSIES RIVER TERMINUS RIGHT INTO HALT ROAD TURN LEFT TO VOORTREKKER, FROM VOORTREKKER ROAD TURN RIGHT TO VASCO BOULEVARD. PASS ROBOTS THEN YOU GET TO MONTE VISTA BOULEVARD FROM THE MONTE VISTA BOULEVARD TURN LEFT YOU GET TO GLENNKUILELAAN THEN YOU TURN RIGHT TO DELMEIDE URN RIGHT YOU GET LETCHWORTH DRIVE, TURN LEFT TO KASTEEL STREET, VRYBURGER AVENUE DE GRANDEL AVENUE TURN RIGHT YOU GET CIRCLE THEN YOU TURN TO DE GRENDEL AVENUE AGAIN TURN LEFT YOU GET VRYBURGER TURN RIGHT YOU GET WYLAND ROAD, TURN RIGHT TO GET SPILBERGEN STREET, TURN LEFT TO COORNHOP STREET, TURN LEFT TO DE ALMEIDA THEN LEFT TO GET MONTELGUE LAAN, TURN RIGHT TO MONTE VISTA BOULEVARD AND RETURN VIA THE SAME ROUTE N90 KHAYELITSHA - PANORAMA CLINIC FROM SITE C TAXI RANK INTO SOLOMON TSHUKU AVENUE TURN LEFT TO LANSDOWNE ROAD, LEFT INTO TUNGWANE ROAD LEFT INTO N2, ALONG N2, ONTO BORCHARDS QUARRY OFF RAMP INTO ROAD, LEFT ONTO 35TH STREET WHICH BECOMES VAN RIEBEECK ROAD LEFT INTO EPPING AVENUE, OVER 21ST AVENUE INTO CONSAI ROAD TO TAXI RANK ELSIES RIVER TERMINUS RIGHT INTO JAN VAN RIEBEECK CROSS TO GIEL BASSON TURN RIGHT TO HENDRICK VERWOERD TURN, LEFT TO HENNIE WINTERBACH, TURN LEFT ТО ROTHSCHILD, TURN RIGHT TO MALMESBURY TURN RIGHT TO GERT VAN ROOYEN, LEFT TO LA PROVINCE TO ROTHSCHILD CROSS TO OLIENHOUT AND BACK TO OLIENHOUT THEN YOU TURN LEFT TO PLATTEKLOOF ROAD JOIN MC INTYRE, LEFT TO VOORTREKKER ROAD TURN RIGHT TO DE LA RETURN VIA THE SAME ROUTE

No. 35418 67

K 60 KHAYELITSHA - GOODWOOD / CASINO _____ FROM SITE C TAXI RANK INTO SOLOMON TSHUKU AVENUE TURN LEFT TO LANSDOWNE ROAD, LEFT INTO TUNGWANE ROAD LEFT INTO N2 ALONG N2, ONTO BORCHARDS QUARRY OFF RAMP INTO MODDERDAM ROAD, LEFT ONTO 35TH STREET WHICH BECOMES VAN VAN RIEBEECK ROAD, LEFT INTO EPPING AVENUE, OVER 21ST AVENUE INTO CONSAI ROAD TO TAXI AT ELSIES RIVER TERMINUS RIGHT INTO HALT ROAD TURN LEFT TO VOORTREKKER ROAD.FROM VOORTREKKER ROAD TURN LEFT TO ANDERSON ROAD TO GOODWOOD STATION AND TURN RIGHT TO FITZROY, TURN LEFT TO VOORTREKKER AND TURN LEFT TO VANGUARD DRIVE ONTO N7 N2 TURN RIGHT MEW WAY AND TURN RIGHT TO LANSDOWNE ROAD ONTO SOLOMON TSHUKU TO SITE C RANK VIA THE SAME ROUTE ADDITIONAL AUTHORITY _____ KHAYELITSHA LONG DISTANCE ROUTES ------L80 KHAYELITSHA - WILLOWVALE _____ FROM TAXI RANK AT THE TREK GARAGE IN LANSDOWNE ROAD KHAYELITSHA, LEFT INTO MEW WAY, LEFT ONTO R300, ONTO N1 ALONG N1 TO BEAUFORT WEST, INTO DONKIN STREET, RIGHT INTO VOORTREKKER STREET, INTO R61, ALONG R61 TO ABERDEEN, LEFT ONTO R57 TO GRAAFF REINET, THEN ALONG THE R61 TO QUEENSTOWN, COFIMVABA, TSOMO, NGQAMAKHWE, BUTTERWORTH, IDUTYWA STRAIGHT TO WILLOWVALE AND RETURN. 537 KHAYELITSHA - EAST LONDON _____ FROM THE TREK GARAGE IN LANSDOWNE ROAD KHAYELITSHA, LEFT INTO MEW WAY, LEFT ONTO N2, LEFT ONTO R300, ONTO N1, ALONG N1 UNTIL BEAUFORT WEST, RIGHT TNTO R61, ALONG R61 TOWARDS GRAAFF REINETTE, TURN RIGHT TO PORT ELIZABETH, THROUGH JANSENVILLE, SOMERSET EAST, ADELAIDE, FORT BEAUFORT, MADALA, ALICE, KING WILLIAMS TOWN TO EAST LONDON AND RETURN ALONG THE SAME ROUTE. C38 KHAYELITSHA - QUEENSTOWN _____ FROM THE TAXI RANK AT THE TREK GARAGE IN LANSDOWNE ROAD KHAYELITSHA, LEFT INTO MEW WAY, LEFT ONTO R300, ONTO N1, ALONG N1 TO BEAUFORT WEST, INTO DONKIN STREET, RIGHT INTO VOORTREKKER STREET, INTO R61, ALONG R61 TO ABERDEEN, LEFT ONTO R57 TO GRAAFF REINET, THEN ALONG THE R61 TO QUEENSTOWN, RIGHT INTO ROBERTSON ROAD, RIGHT INTO CALDERWOOD STREET TO TAXI RANK IN CALDERWOOD STREET QUEENSTOWN AND RETURN ALONG THE SAME ROUTE. F55 KHAYELITSHA - KING WILLIAMSTOWN FROM TAXI RANK AT THE TREK GARAGE IN KHAYELITSHA, INTO LANSDOWNE ROAD, LEFT INTO MEW WAY, RIGHT ONTO N2, ALONG N2 TO KING WILLIAMSTOWN AND RETURN ALONG THE SAME ROUTE. L79 KHAYELITSHA - LADY FRERE _____ FROM TAXI RANK AT THE TREK GARAGE IN LANSDOWNE ROAD KHAYELITSHA, LEFT INTO MEW WAY, LEFT ONTO R300, ONTO N1 ALONG N1 TO BEAUFORT WEST INTO DONKIN STREET, RIGHT INTO VOORTREKKER STREET, INTO R61, ALONG R61 TO ABERDEEN,

LEFT ONTO R57 TO GRAAF REINET, THEN ALONG THE R61 TO QUEENSTOWN, STRAIGHT TO LADY FRERE AND RETURN THE SAME ROUTE. E9 KHAYELITSHA - EAST LONDON _____ FROM TAXI RANK AT THE TREK GARAGE IN KHAYELITSHA, INTO LANSDOWNE ROAD, LEFT INTO MEW WAY, RIGHT ONTO N2, ALONG N2 TO KING WILLIAMSTOWN, ALONG N2 TO THE AMALINDA OFF-RAMP IN EAST LONDON, PROCEED ALONG THE OFF-RAMP TO THE STOP STREET, TURN RIGHT INTO VOORTREKKER ROAD AND PROCEED ALONG VOORTREKKER ROAD WHICH BECOMES AMALINDA MAIN ROAD TO THE FRERE HOSPITAL, TURN RIGHT INTO LENNOX ROAD AND PROCEED TO THE 4 WAY STOP AT THE ORIENTAL PLAZA, PROCEED ALONG MILNER ROAD TO THE STOP STREET, TURN RIGHT INTO ST. JOHN'S ROAD TO THE ROBOT, THEN TURN LEFT INTO NORT WEST EXPRESS WAY, PROCEED ALONG NORTH WEST EXPRESS WAY WHICH BECOMES BUFFALO STREET, TURN INTO EAST LONDON TAXI CITY RANK AND RETURN. E98 KHAYELITSHA - UMTATA _____ FROM THE TAXI RANK AT THE TREK GARAGE IN LANSDOWNE ROAD KHAYELITSHA, LEFT INTO MEW WAY, LEFT ONTO R300, ONTO N1, ALONG N1 TO BEAUFORT WEST, INTO DONKIN STREET, RIGHT INTO VOORTREKKER STREET, INTO R61, ALONG R61 TO ABERDEEN, LEFT ONTO R57 TO GRAAFF REINET, THEN ALONG THE R61 TO QUEENSTOWN, RIGHT INTO ROBERTSON ROAD, RIGHT INTO CALDERWOOD STREET TO TAXI RANK IN CALDERWOOD STREET QUEENSTOWN, INTO R61 TO TAXI RANK IN UMTATA AND RETURN ALONG THE SAME ROUTE. 060 KHAYELITSHA - MDANTSANE _____ ROUTE DESCRIPTION FROM KHAYELITSHA LEFT INTO MEW WAY, LEFT ONTO R300, RIGHT ONTO N1 ALONG Ν1 TO BEAUFORT WEST RIGHT ONTO R61 TO ABERDEEN, RIGHT ONTO R63 TO KEISKAMMAHOEK, PROCEED ALONG R352 TO TANDALA, LEFT ONTO N2 TO KING WILLIAMS TOWN, RIGHT INTO WELLINGTON STREET TO TAXI RANK IN KING WILLIAMS TOWN, MDANTSANE AND RETURN THE SAME ROUTE. 061 KHAYELITSHA - MDANTSANE _____ FROM KHAYELITSHA LEFT INTO MEW WAY, RIGHT ONTO N2, PAST SOMERSET WEST, GRABOUW, CALEDON, SWELLENDAM, RIVERSDALE, GEORGE, KNYSNA, HUMANSDORP, PORT ELIZABETH, GRAHAMSTOWN TO FISH RIVER NEAR PEDDIE AND RAY TO KING WILLIAMS TOWN MDANTSANE AND RETURN THE SAME ROUTE. E97 KHAYELITSHA - MDANTSANE _____ FROM TAXI RANK AT THE TREK GARAGE IN KHAYELITSHA, INTO LANSDOWNE ROAD, LEFT INTO MEW WAY, RIGHT ONTO N2, ALONG N2 TO PORT ELIZABETH, INTO R72, ALONG R72 TO TAXI RANK IN MDANTSANE AND RETURN ALONG THE SAME ROUTE SUBJECT TO THE CONDITION THAT ON THE FORWARD JOURNEY NO PASSENGERS ARE PICKED -UP AFTER LEAVING KHAYELITSHA AND ON THE RETURN JOURNEY NO PASSENGERS ARE DROPPED-OFF BEFORE REACHING KHAYELITSHA. M51 KHAYELITSHA - MATATIELE FROM TAXI RANK AT THE TREK GARAGE IN LANSDOWNE ROAD KHAYELITSHA, LEFT INTO MEW-WAY, LEFT ONTO R300, ONTO N1 ALONG N1 TO BEAUFORT WEST, INTO DONKIN

STREET, RIGHT INTO VOORTREKKER STREET, INTO R61 TO ABERDEEN, LEFT ONTO R57 TO GRAAF REINET, LEFT ONTO N10 TO MIDDELBURG, LEFT ONTO R58 TO STEYNSBURG, MOLTENO, DORDRECHT, ELLIOT, INDWE, MACLAER, MOUNT FLETCHER STRAIGHT TO MATATIELE AND RETURN THE SAME ROUTE. E20 KHAYELITSHA - TSOLO _____ FROM TAXI RANK AT THE TREK GARAGE KHAYELITSHA, INTO LANSDOWNE ROAD, LEFT INTO MEW WAY, LEFT ONTO N2, ALONG N2, LEFT ONTO R300 TOWARDS N1, ONTO N1, ALONG N1 TO RICHMOND, RIGHT ONTO R398, ALONG R398 TO MIDDELBURG, ONTO R56, ALONG R56 TO INDWE, RIGHT ONTO R396, ALONG R396 TO TAXI RANK AT TSOLO AND RETURN ALONG THE SAME ROUTE. F61 KHAYELITSHA - TELLE BRIDGE _____ FROM TAXI RANK AT TREK GARAGE IN LANSDOWNE ROAD KHAYELITSHA, LEFT INTO MEW WAY, LEFT ONTO N2, ALONG N2 TO R300, ONTO R300 TO N1, ONTO N1 TO COLESBERG. RIGHT ONTO R58 TO LADY GREY, RIGHT ONTO R393 TO STERKSPRUIT ONTO PALMIET AΤ TELLE BRIDGE AND RETURN ALONG THE SAME ROUTE. KHAYELITSHA - EAST LONDON ------FROM KHAYELITSHA, LEFT ONTO R300, ONTO N1, ALONG N1, TO BEAUFORT WEST, RIGHT INTO R61 TOWARDS GRAAF REINET, PEASTON, THROUGH JANSENVILLE, SOMERSET, BISHO, MDANTSANE, EAST LONDON AND RETURN THE SAME ROUTE. KHAYELITSHA - JOHNANNESBURG _____ FROM KHAYELITSHA INTO MEW WAY, RIGHT INTO N2 LEFT TO R300 ONTO N1 ALONG Ν1 TO LAINGSBURG, BEAUFORT WEST STRAIGHT INTO N1, THREE SISTER, TURN LEFT N12 VICTORIA WEST BRITSTOWN, HOPE TOWN, BLOEMHOF, KIMBERLEY, WARRENTON, HOPSTAD, VENTERSDORP, POTCHEFSTROOM, JOHANNESBURG AND RETURN. OP.8245839. (2) MKOKO SANGO WISEMAN SW ID NO 7108155071081. (3) DISTRICT: CAPE TOWN. POSTAL ADDRESS: POSTNET SUITE 105, PRIVATE BAG X 19, MILNERTON, 7441. (4) NEW APPLICATION. (5) 1 X 13 PASSENGERS. (6) THE CONVEYANCE OF TAXI PASSENGERS. (7) AUTHORITY: I19 DU NOON - TABLE VIEW - MELKBOSSTRAND _____ FROM TAXI RANK DU NOON, LEFT INTO POTSDAM ROAD, RIGHT INTO BLAAUWBERG ROAD THEN RIGHT INTO MARINE DRIVE WHICH BECOMES OTTO DU PLESSIS DRIVE, TILL 6TH AVENUE, MELKBOSSTRAND AND RETURN ALONG THE SAME ROUTE. 120 DU NOON - TABLE VIEW - MELKBOSSTRAND _____ FROM TAXI RANK DU NOON, LEFT INTO POTSDAM ROAD, RIGHT INTO BLAAUWBERG ROAD, THEN RIGHT INTO MARINE DRIVE, WHICH BECOMES OTTO DU PLESSIS DRIVE TILL 6ТН AVENUE, MELKBOSSTRAND, THEN PROCEED ALONG OTTO DU PLESSIS DRIVE, TILL R27 WEST COAST ROAD, PROCEED OVER R27 WEST COAST ROAD, TILL N7 INTERSECTION THEN TURN RIGHT INTO N7, THEN RIGHT INTO POTSDAM ROAD TO DU NOON RANK. 122 DU NOON - JOE SLOVO PARK

_____ FROM DU NOON TAXI RANK, LEFT INTO POTSDAM ROAD WHICH BECOMES KOEBERG ROAD, LEFT INTO RACECOURSE ROAD, THEN RIGHT INTO OMURAMBA ROAD THEN RIGHT INTO FREEDOM WAY, AND LEFT INTO KOEBERG ROAD TILL CENTRE POINT, MILNERTON AND RETURN ALONG THE SAME ROUTE. I21 DU NOON - MONTAGUE GARDENS ------FROM DU NOON TAXI RANK, LEFT INTO POTSDAM ROAD, WHICH BECOMES KOEBERG ROAD, THEN LEFT IN MONTAGUE DRIVE, MONTAGUE GARDENS AND RETURN ALONG THE SAME ROUTE. F27 DU NOON - FRANKDALE _____ FROM TAXI RANK IN DU NOON, LEFT INTO POTSDAM ROAD, LEFT INTO N7, ALONG THE N7, LEFT INTO FRANKDALE AND RETURN ALONG THE SAME ROUTE. SUBJECT TO THE CONDITION THAT ON THE FORWARD JOURNEY, ONCE THE VEHICLE HAS LEFT DU NOON NO FURTHER PASSENGERS WILL BE PICKED UP AND ON THE RETURN JOURNEY NO PASSENGERS TO BE DROPPED OFF BEFORE REACHING DU NOON. F26 DU NOON - MAITLAND RAILWAY STATION MAITLAND _____ FROM TAXI RANK IN DU NOON, LEFT INTO POTSDAM ROAD, WHICH BECOMES KOEBERG ROAD, ALONG KOEBERG ROAD, LEFT INTO CORONATION ROAD, RIGHT INTO STATION ROAD TO MAITLAND RAILWAY STATION, MAITLAND AND RETURN ALONG THE SAME ROUTE SUBJECT TO THE CONDITION THAT ON THE FORWARD JOURNEY ONCE THE VEHICLE HAS LEFT DU NOON NO FURTHER PASSENGERS WILL BE PICKED UP AND ON THE RETURN JOURNEY NO PASSENGERS TO BE DROPPED OFF BEFORE REACHING DU NOON. M6 DU NOON - CAPE TOWN _____ FROM DU NOON TAXI RANK INTO POTSDAM ROAD INTO KOEBERG ROAD RIGHT INTO VOORTREKKER ROAD ROUND CIRCLE INTO ALBERT ROAD INTO RUSSEL ROAD INTO SIR LOWRY ROAD RIGHT INTO OSWALD PIROW AND LEFT ONTO CAPE TOWN STATION DECK TAXI RANK AND RETURN ALONG THE SAME ROUTE. F25 DU NOON - BOTHASIG _____ FROM TAXI RANK IN DU NOON, LEFT INTO POTSDAM ROAD, INTO KOEBERG ROAD, LEFT INTO MONTAGUE DRIVE, LEFT INTO BOSMANSDAM ROAD, LEFT INTO VRYBURGER ROAD ΤO BOTHASIG SHOPPING CENTRE BOTHASIG AND RETURN ALONG THE SAME ROUTE SUBJECT TO THE CONDITION THAT ON THE FORWARD JOURNEY ONCE THE VEHICLE HAS LEFT DU NOON NO FURTHER PASSENGERS WILL BE PICKED-UP AND ON THE RETURN JOURNEY NO PASSENGERS TO BE DROPPED-OFF BEFORE REACHING DU NOON. M65 DU NOON - BELLVILLE _____ FROM DU NOON TAXI RANK INTO POSTDAM ROAD INTO PLATTEKLOOF INTO MCINTYRE, FRANS CONRADIE INTO DURBAN ROAD TO TAXI RANK BELLVILLE AND RETURN. J63 DU-NOON - PARKLANDS _____ FROM DU NOON TAXI RANK INTO POTSDAM ROAD, RIGHT INTO BLAAUWBERG ROAD, THEN RIGHT INTO GIE ROAD, LEFT INTO PARKLANDS MAIN ROAD, UNTIL SHOPPING CENTRE, LEFT INTO LINK ROAD CROSS R27, WEST COAST ROAD, INTO PORTERFIELD ROAD,

RIGHT INTO WILLOW ROAD, RIGHT INTO WINCHESTER ROAD, LEFT INTO SANDOWN ROAD TILL LAST CIRCLE AND RETURN ALONG THE SAME ROUTE TO DU-NOON. OP.8246088. (2) LONDT KAUTHAR K ID NO 7706080164085. (3) DISTRICT: WYNBERG. POSTAL ADDRESS: 31 CONRAD ROAD, OTTERY, OTTERY, 7941. (4) NEW APPLICATION. (5) 1 X 16 PASSENGERS. (6) THE CONVEYANCE OF OTHER. (7) AUTHORITY: SCHOLAR SERVICE _____ FROM 31 CONRAD ROAD OTTERY, PICKING UP LEARNERS IN OTTERY AND LOTUS RIVER ΤO THEIR RESPECTIVE SCHOOLS NAMELY PELICAN PARK SECONDARY, GRASSDALE SECONDARY SCHOOL, LOTUS RIVER PRIMARY SCHOOL, FAIRVIEW PRIMARY, PLANTATION PRIMARY SCHOOL, BATSWOOD PRIMARY SCHOOL AND FERNDALE PRIMARY SCHOOL AND RETURN. 8246170. (2) PLAATJIES MENGRAL EUGENE ME ID NO 8207085265083. (3) DISTRICT: GEORGE. POSTAL ADDRESS: P O BOX 3566, GEORGE INDUSTRIA, GEORGE, 6536. (4) ADDITIONAL AUTHORITY, PERMIT NO. 506268/4 FROM PLAATJIES MENGRAL EUGENE ME (13 X PASSENGERS, DISTRICT: GEORGE). (5) 1 X 13 PASSENGERS. (6) THE CONVEYANCE OF TAXI PASSENGERS. (7) AUTHORITY: Permit No. 506268/4 888 PARKDENE - GEORGE _____ FROM POINTS WITHIN THE SUBURB OF PARKDENE ALONG MAIN STREET RIGHT INTO SANDKRAAL ROAD INTO ALBERT STREET RIGHT INTO CRADOCK STREET RIGHT INTO TAXI RANK AT CRADOCK STREET GEORGE AND RETURN ALONG THE SAME ROUTE. CHARTER SERVICES FROM POINTS SITUATED FROM GEORGE TO POINTS WITHIN THE REPUBLIC OF SOUTH AFRICA AND RETURN. ADDITIONAL AUTHORITY _____ S46 PARKDENE - GARDEN ROUTE MALL -----FROM PARKEDENE MAIN STREET LEFT INTO SANDKRAAL ROAD LEFT INTO N2 LEFT TNTO KNYSNA ROAD LEFT INTO GARDEN ROUTE MALL AND RETURN. R98 PARKDENE - GARDEN ROUTE MALL FROM PARKDENE LEFT INTO SANDKRAAL ROAD, LEFT INTO KNYSNA ROAD, LEFT INTO KNYSNA ROAD, LEFT INTO GARDEN ROUTE MALL AND BACK ON THE SAME ROUTE. OP.8246201. (2) WILSON JANA J ID NO 7305210810186. (3) DISTRICT: CAPE TOWN. POSTAL ADDRESS: PO BOX 50656, WATERFRONT, CAPE TOWN, 8000. (4) NEW APPLICATION. (5) 1 X 14 PASSENGERS. (6) THE CONVEYANCE OF TOURISTS. (7) AUTHORITY: TOURIST SERVICE _____ FROM PICK UP POINTS SITUATED WITHIN A RADIUS OF 35 KILOMETRES FROM CAPE TOWN INTERNATIONAL AIRPORT TO PLACES WITHIN THE RSA AND RETURN. OP.8246229. (2) MOERAT A A ID NO 4802105104082. (3) DISTRICT: GOODWOOD.

POSTAL ADDRESS: 17 CESSNA CRESCENT, KENSINGTON, KENSINGTON, 7405. (4) NEW APPLICATION. (5) 1 X 46 PASSENGERS. (6) THE CONVEYANCE OF OTHER. (7) AUTHORITY:

CHARTER SERVICE FROM PICK UP POINTS WITHIN A RADIUS 100KM FROM PLACE OF BUSINESS SITUATED AT 17 CESSNA CRESCENT KENSIGNTON TO POINTS WITHIN THE RSA AND RETURN ALONG THE SAME ROUTE. TOURIST SERVICE _____ FROM PICK UP POINTS WITHIN A RADIUS 100KM FROM PLACE OF BUSINESS SITUATED AT 17 CESSNA CRESCENT KENSIGNTON TO POINTS WITHIN THE RSA AND RETURN ALONG THE SAME ROUTE. OP.8246271. (2) MPOZA MZIMKULU VICTOR MV ID NO 5001175636086. (3) DISTRICT: WYNBERG. POSTAL ADDRESS: 9 MQHAYI STREET, LANGA, 7455 C/O CODETA - KHAYELITSHA CODETA KUWAIT RANK; SOLOMON, TSHUKU AVE; TRUST FUND OFFICE, SITE C; KHAYELITSHA, 7784. (4) ADDITIONAL AUTHORITY, PERMIT NO. 1784268/0 FROM MPOZA MZIMKULU VICTOR MV (14 X PASSENGERS, DISTRICT: WYNBERG). (5) 1 X 14 PASSENGERS. (6) THE CONVEYANCE OF TAXI PASSENGERS. (7) AUTHORITY: Permit No. 1784268/0 607 KHAYELITSHA - CAPE TOWN _____ FROM TAXI RANK AT SITE C, KHAYELITSHA, RIGHT INTO HOZA STREET, LEFT INTO LANSDOWNE ROAD TOWARDS MEW WAY, LEFT AT TRAFFIC SIGNAL AT MEW WAY, LEFT ONTO N2, PROCEED ALONG N2 WHICH BECOMES SETTLERS WAY, ALONG SETTLERS WAY, INTO EASTERN BOULEVARD, LEFT INTO OSWALD PIROW STREET, RIGHT INTO TOP DECK CAPE TOWN RAILWAY STATION CAPE TOWN AND RETURN ALONG THE SAME ROUTE SUBJECT TO THE CONDITION THAT ON THE FORWARD JOURNEY NO PASSENGERS ARE PICKED-UP OR SET DOWN AFTER THE VEHICLE HAS LEFT KHAYELITSHA AND ONLY DROPPED-OFF AT TOP DECK CAPE TOWN RAILWAY STATION AND ON THE RETURN JOURNEY NO PASSENGERS BE PICKED-UP AFTER LEAVING TOP DECK CAPE TOWN RAILWAY STATION AND ONLYDROPPED-OFF AFTER REACHING. E79 KUWAIT - HARARE _____ FROM TAXI RANK IN SITE C KUWAIT, LEFT INTO SOLOMON TSHUKU STREET, LEFT TNTO MAPHONGWANA AVE, RIGHT INTO LANSDOWNE ROAD, INTO LUZUKO AND DRIFTSAND, TNTO OLD FAURE ROAD, BACK INTO LANSDOWNE ROAD, RIGHT INTO MEW WAY, LEFT INTO PAMA ROAD, RIGHT INTO KUSANA ROAD, RIGHT INTO MAKABENI ROAD, LEFT INTO SPINE ROAD, LEFT INTO NTLAZANE ROAD, RIGHT INTO STEVE BIKO ROAD, LEFT INTO BUKWAYO ROAD, RIGHT INTO NCUMO ROAD, RIGHT INTO FUNZA STREET, INTO KUYASA, INTO WALTER SISULU ROAD, INTO MAKAYA OSCAR MPETHA, INTO TAMBO ROAD, INTO BATANDWA NDONDO ROAD TO HARARE AND RETURN ALONG THE SAME ROUTE. E80 KUWAIT - MAKAYA _____ FROM TAXI RANK IN SITE C KUWAIT, LEFT INTO SOLOMON TSHUKU STREET, LEFT INTO MAPHONGWANA AVE, RIGHT INTO LANSDOWNE ROAD, INTO LUZUKO AND DRIFTSAND, INTO OLD FAURE ROAD, BACK INTO LANSDOWNE ROAD, RIGHT INTO MEW WAY, LEFT INTO PAMA ROAD, RIGHT INTO KUSANA ROAD, RIGHT INTO MAKABENI ROAD, LEFT INTO

SPINE ROAD, INTO LWANDLE DRIVE, INTO ALBERTINA SISULU, INTO MONGEZI ROAD, INTO LAWULO, RIGHT INTO LANSDOWNE ROAD, INTO TUTUAVE, RIGHT INTO LINDELA ROAD TO MAKAZA AND RETURN ALONG THE SAME ROUTE. E81 KUWAIT - MACASSAR ------FROM TAXI RANK IN SITE C KUWAIT, RIGHT INTO SOLOMON TSHUKU STREET, LEFT INTO LANSDOWNE ROAD, RIGHT INTOMEW WAY, LEFT INTO PAMA ROAD, LEFT INTO BONGA DRIVE (M45), INTO SULANI DRIVE, INTO NYATHI AVE, INTO LANSDOWNE ROAD, , RIGHT INTO FUKUTHA ROAD, INTO CEKECHA ROAD TO MACASSAR AND RETURN ALONG THE SAME ROUTE. ADDITIONAL AUTHORITY ------L80-KHAYELITSHA - WILLOWVALE _____ FROM TAXI RANK AT THE TREK GARAGE IN LANSDOWNE ROAD KHAYELITSHA, LEFT TNTO MEW WAY, LEFT ONTO R300, ONTO N1 ALONG N1 TO BEAUFORT WEST, INTO DONKIN STREET, RIGHT INTO VOORTREKKER STREET, INTO R61, ALONG R61 TO ABERDEEN, LEFT ONTO R57 TO GRAAFF REINET, THEN ALONG THE R61 TO QUEENSTOWN, COFIMVABA, TSOMO, NGQAMAKHWE, BUTTERWORTH, IDUTYWA STRAIGHT TO WILLOWVALE AND RETURN. 537 KHAYELITSHA - EAST LONDON _____ FROM THE TREK GARAGE IN LANSDOWNE ROAD KHAYELITSHA, LEFT INTO MEW WAY, TTTT ONTO N2, LEFT ONTO R300, ONTO N1, ALONG N1 UNTIL BEAUFORT WEST, RIGHT TNTO R61, ALONG R61 TOWARDS GRAAFF REINETTE, TURN RIGHT TO PORT ELIZABETH, THROUGH JANSENVILLE, SOMERSET EAST, ADELAIDE, FORT BEAUFORT, MADALA, ALICE, KING WILLIAMS TOWN TO EAST LONDON AND RETURN ALONG THE SAME ROUTE. C38-KHAYELITSHA - QUEENSTOWN FROM THE TAXI RANK AT THE TREK GARAGE IN LANSDOWNE ROAD KHAYELITSHA, LEFT INTO MEW WAY, LEFT ONTO R300, ONTO N1, ALONG N1 TO BEAUFORT WEST, INTO DONKIN STREET, RIGHT INTO VOORTREKKER STREET, INTO R61, ALONG R61 TO ABERDEEN, LEFT ONTO R57 TO GRAAFF REINET, THEN ALONG THE R61 TO QUEENSTOWN, RIGHT INTO ROBERTSON ROAD, RIGHT INTO CALDERWOOD STREET TO TAXI RANK IN CALDERWOOD STREET QUEENSTOWN AND RETURN ALONG THE SAME ROUTE. F55-KHAYELITSHA - KING WILLIAMSTOWN _____ FROM TAXI RANK AT THE TREK GARAGE IN KHAYELITSHA, INTO LANSDOWNE ROAD, LEFT INTO MEW WAY, RIGHT ONTO N2, ALONG N2 TO KING WILLIAMSTOWN AND RETURN ALONG THE SAME ROUTE. L79-KHAYELITSHA - LADY FRERE _____ FROM TAXI RANK AT THE TREK GARAGE IN LANSDOWNE ROAD KHAYELITSHA, LEFT TNTO MEW WAY, LEFT ONTO R300, ONTO N1 ALONG N1 TO BEAUFORT WEST INTO DONKIN STREET, RIGHT INTO VOORTREKKER STREET, INTO R61, ALONG R61 TO ABERDEEN, LEFT ONTO R57 TO GRAAF REINET, THEN ALONG THE R61 TO QUEENSTOWN, STRAIGHT TO LADY FRERE AND RETURN THE SAME ROUTE. E9-KHAYELITSHA - EAST LONDON

FROM TAXI RANK AT THE TREK GARAGE IN KHAYELITSHA, INTO LANSDOWNE ROAD, LEFT INTO MEW WAY, RIGHT ONTO N2, ALONG N2 TO KING WILLIAMSTOWN, ALONG N2 TO THE AMALINDA OFF-RAMP IN EAST LONDON, PROCEED ALONG THE OFF-RAMP TO THE STOP STREET, TURN RIGHT INTO VOORTREKKER ROAD AND PROCEED ALONG VOORTREKKER ROAD WHICH BECOMES AMALINDA MAIN ROAD TO THE FRERE HOSPITAL, TURN RIGHT INTO LENNOX ROAD AND PROCEED TO THE 4 WAY STOP AT THE ORIENTAL PLAZA, PROCEED ALONG MILNER ROAD TO THE STOP STREET, TURN RIGHT INTO ST. JOHN'S ROAD TO THE ROBOT, THEN TURN LEFT INTO NORT WEST EXPRESS WAY, PROCEED ALONG NORTH WEST EXPRESS WAY WHICH BECOMES BUFFALO STREET, TURN INTO EAST LONDON TAXI CITY RANK AND RETURN. E98-KHAYELITSHA - UMTATA _____ FROM THE TAXI RANK AT THE TREK GARAGE IN LANSDOWNE ROAD KHAYELITSHA, LEFT INTO MEW WAY, LEFT ONTO R300, ONTO N1, ALONG N1 TO BEAUFORT WEST, INTO DONKIN STREET, RIGHT INTO VOORTREKKER STREET, INTO R61, ALONG R61 TO ABERDEEN, LEFT ONTO R57 TO GRAAFF REINET, THEN ALONG THE R61 TO QUEENSTOWN, RIGHT INTO ROBERTSON ROAD, RIGHT INTO CALDERWOOD STREET TO TAXI RANK IN CALDERWOOD STREET QUEENSTOWN, INTO R61 TO TAXI RANK IN UMTATA AND RETURN ALONG THE SAME ROUTE. 060-KHAYELITSHA - MDANTSANE _____ FROM KHAYELITSHA LEFT INTO MEW WAY, LEFT ONTO R300, RIGHT ONTO N1 ALONG Ν1 TO BEAUFORT WEST RIGHT ONTO R61 TO ABERDEEN, RIGHT ONTO R63 TO KEISKAMMAHOEK, PROCEED ALONG R352 TO TANDALA, LEFT ONTO N2 TO KING WILLIAMS TOWN, RIGHT INTO WELLINGTON STREET TO TAXI RANK IN KING WILLIAMS TOWN, MDANTSANE AND RETURN THE SAME ROUTE. 061-KHAYELITSHA - MDANTSANE _____ FROM KHAYELITSHA LEFT INTO MEW WAY, RIGHT ONTO N2, PAST SOMERSET WEST, GRABOUW, CALEDON, SWELLENDAM, RIVERSDALE, GEORGE, KNYSNA, HUMANSDORP, PORT ELIZABETH, GRAHAMSTOWN TO FISH RIVER NEAR PEDDIE AND RAY TO KING WILLIAMS TOWN MDANTSANE AND RETURN THE SAME ROUTE. E97-KHAYELITSHA - MDANTSANE FROM TAXI RANK AT THE TREK GARAGE IN KHAYELITSHA, INTO LANSDOWNE ROAD, LEFT INTO MEW WAY, RIGHT ONTO N2, ALONG N2 TO PORT ELIZABETH, INTO R72, ALONG R72 TO TAXI RANK IN MDANTSANE AND RETURN ALONG THE SAME ROUTE SUBJECT TO THE CONDITION THAT ON THE FORWARD JOURNEY NO PASSENGERS ARE PICKED -UP AFTER LEAVING KHAYELITSHA AND ON THE RETURN JOURNEY NO PASSENGERS ARE DROPPED-OFF BEFORE REACHING KHAYELITSHA. M51-KHAYELITSHA - MATATIELE _____ FROM TAXI RANK AT THE TREK GARAGE IN LANSDOWNE ROAD KHAYELITSHA, LEFT TNTO MEW-WAY, LEFT ONTO R300, ONTO N1 ALONG N1 TO BEAUFORT WEST, INTO DONKIN STREET, RIGHT INTO VOORTREKKER STREET, INTO R61 TO ABERDEEN, LEFT ONTO R57 TO GRAAF REINET, LEFT ONTO N10 TO MIDDELBURG, LEFT ONTO R58 TO STEYNSBURG,

No. 35418 75

MOLTENO, DORDRECHT, ELLIOT, INDWE, MACLAER, MOUNT FLETCHER STRAIGHT TO MATATIELE AND RETURN THE SAME ROUTE. E20-KHAYELITSHA - TSOLO _____ FROM TAXI RANK AT THE TREK GARAGE KHAYELITSHA, INTO LANSDOWNE ROAD, LEFT INTO MEW WAY, LEFT ONTO N2, ALONG N2, LEFT ONTO R300 TOWARDS N1, ONTO N1, ALONG N1 TO RICHMOND, RIGHT ONTO R398, ALONG R398 TO MIDDELBURG, ONTO R56, ALONG R56 TO INDWE, RIGHT ONTO R396, ALONG R396 TO TAXI RANK AT TSOLO AND RETURN ALONG THE SAME ROUTE. F61-KHAYELITSHA - TELLE BRIDGE ------FROM TAXI RANK AT TREK GARAGE IN LANSDOWNE ROAD KHAYELITSHA, LEFT INTO MEW WAY, LEFT ONTO N2, ALONG N2 TO R300, ONTO R300 TO N1, ONTO N1 TO COLESBERG, RIGHT ONTO R58 TO LADY GREY, RIGHT ONTO R393 TO STERKSPRUIT ONTO PALMIET AТ TELLE BRIDGE AND RETURN ALONG THE SAME ROUTE. KHAYELITSHA - EAST LONDON _____ FROM KHAYELITSHA, LEFT ONTO R300, ONTO N1, ALONG N1, TO BEAUFORT WEST, RIGHT INTO R61 TOWARDS GRAAF REINET, PEASTON, THROUGH JANSENVILLE, SOMERSET, BISHO, MDANTSANE, EAST LONDON AND RETURN THE SAME ROUTE. KHAYELITSHA - JOHNANNESBURG FROM KHAYELITSHA INTO MEW WAY, RIGHT INTO N2 LEFT TO R300 ONTO N1 ALONG Ν1 TO LAINGSBURG, BEAUFORT WEST STRAIGHT INTO N1, THREE SISTER, TURN LEFT N12 VICTORIA WEST BRITSTOWN, HOPE TOWN, BLOEMHOF, KIMBERLEY, WARRENTON, HOPSTAD, VENTERSDORP, POTCHEFSTROOM, JOHANNESBURG AND RETURN. OP.8246274. (2) MPOZA MZIMKULU VICTOR MV ID NO 5001175636086. (3) DISTRICT: WYNBERG. POSTAL ADDRESS: 9 MQHAYI STREET, LANGA, 7455 C/O CODETA - KHAYELITSHA CODETA KUWAIT RANK; SOLOMON, TSHUKU AVE; TRUST FUND OFFICE, SITE C; KHAYELITSHA, 7784. (4) ADDITIONAL AUTHORITY, PERMIT NO. 1754971/3 FROM MPOZA MZIMKULU VICTOR MV (12 X PASSENGERS, DISTRICT: WYNBERG). (5) 1 X 12 PASSENGERS. (6) THE CONVEYANCE OF TAXI PASSENGERS. (7) AUTHORITY: Permit No. 1754971/3 607 KHAYELITSHA - CAPE TOWN _____ FROM TAXI RANK AT SITE C, KHAYELITSHA, RIGHT INTO HOZA STREET, LEFT INTO LANSDOWNE ROAD TOWARDS MEW WAY, LEFT AT TRAFFIC SIGNAL AT MEW WAY, LEFT ONTO N2, PROCEED ALONG N2 WHICH BECOMES SETTLERS WAY, ALONG SETTLERS WAY, INTO EASTERN BOULEVARD, LEFT INTO OSWALD PIROW STREET, RIGHT INTO TOP DECK CAPE TOWN RAILWAY STATION CAPE TOWN AND RETURN ALONG THE SAME ROUTE SUBJECT TO THE CONDITION THAT ON THE FORWARD JOURNEY NO PASSENGERS ARE PICKED-UP OR SET DOWN AFTER THE VEHICLE HAS LEFT KHAYELITSHA AND ONLY DROPPED-OFF AT TOP DECK CAPE TOWN RAILWAY STATION AND ON THE RETURN JOURNEY NO PASSENGERS BE PICKED-UP AFTER LEAVING TOP DECK CAPE TOWN RAILWAY STATION AND ONLY DROPPED-OFF AFTER REACHING KHAYELITSHA.

INTO SETTLERS WAY, INTO MEW WAY, INTO LANSDOWNE ROAD TO TAXI RANK AT SITE С KHAYELITSHA SUBJECT TO THE FOLLOWING CONDITION: 1) THAT PASSENGERS ARE NOT PICKED UP IN SEA POINT, 2) SUBJECT TO THE CONDITION THAT PASSENGERS ARE ONLY PICKED UP AT TOP DECK CAPE TOWN RAILWAY STATION ON THE RETURN JOURNEY AND 3) SUBJECT TO THE CONDITION THAT NO PASSENGERS ARE SET DOWN OR PICKED-UP ON WESTERN BOULEVARD. E79:KUWAIT- HARARE _____ FROM SUTE C KUWAIT RANK LEFT INTO SOLOMON TSHUKU LEFT INTO MAPHONGWANA AVENUE INTO LANSDOWNE ROAD VIA LUZUKO AND DRIFTSANDS OLD FAURE ROAD BACK INTO LANSDOWNE ROAD RIGHT INTO SPINE ROAD LEFT INTO NTLAZANE ROAD RIGHT INTO STEVE BIKO ROAD LEFT INTO BUKWAYO ROAD RIGHT INTO NCUMO ROAD RIGHT INTO FUNZA STREET VIA KUYASA INTO WALTRE SISULU ROAD VIA MAKAYA OSCAR MPETHA INTO TAMBO ROAD INTO BATANDWA NDONDO ROAD TO HARARE AND RETURN VIA THE SAME ROUTE. E 80:KUWAIT - MAKAYA _____ FROM SITE C KUWAIT RANK LEFT INTO SOLOMON YTSHUKU LEFT INTO MAPHONGWANA AVENUE RIGHT INTO LANSDOWNE ROAD VIA LUZUKO AND DRIFTSANDS OLD FAURE ROAD BACK INTO LANSDOWNE ROAD RIGHT INTO MEW WAY LEFT INTO PAMA ROAD RIGHT TNTO KUSASA ROAD RIGTH INTO MAKABENI ROAD LEFT INTO SPINE ROAD INTO LWANDLE DRIVE INTO ALBERTINA SISULU INTO MONGEZI ROAD INTO LAWULO RIGHT INTO LANSDOWNE INTO TUTU AVENUE RIGTH INTO LANSDOWNE ROAD LEFT INTO LINDELA ROAD TO MAKAZA AND RETURN VIA THE SAME ROUTE. E81:KUWAIT- MACASSRAR -----_____ FROM SITE C KUWAIT RANK RIGHT INTO SOLOMON TSHUKU LEFT INTO LANSDOWNE ROAD RIGHT INTO MEW WAY LEFT INTO PAMA ROAD LEFT INTO BONGA DRIVE (M45) INTO SULANI DRIVE INTO NYATHI AVENUE INTO LANSDOWNE ROAD RIGHT INTO FUKUTHA ROAD INTO CEKETHA ROAD TO MACASSRA AND RETURN VIA THE SAME ROUTE. ADDITIONAL AUTHORITY _____ L80 KHAYELITSHA - WILLOWVALE FROM TAXI RANK AT THE TREK GARAGE IN LANSDOWNE ROAD KHAYELITSHA, LEFT INTO MEW WAY, LEFT ONTO R300, ONTO N1 ALONG N1 TO BEAUFORT WEST, INTO DONKIN STREET, RIGHT INTO VOORTREKKER STREET, INTO R61, ALONG R61 TO ABERDEEN, LEFT ONTO R57 TO GRAAFF REINET, THEN ALONG THE R61 TO QUEENSTOWN, COFIMVABA, TSOMO, NGQAMAKHWE, BUTTERWORTH, IDUTYWA STRAIGHT TO WILLOWVALE AND RETURN. 537 KHAYELITSHA - EAST LONDON _____ FROM THE TREK GARAGE IN LANSDOWNE ROAD KHAYELITSHA, LEFT INTO MEW WAY, LEFT ONTO N2, LEFT ONTO R300, ONTO N1, ALONG N1 UNTIL BEAUFORT WEST, RIGHT TNTO R61, ALONG R61 TOWARDS GRAAFF REINETTE, TURN RIGHT TO PORT ELIZABETH, THROUGH JANSENVILLE, SOMERSET EAST, ADELAIDE, FORT BEAUFORT, MADALA, ALICE,

KING WILLIAMS TOWN TO EAST LONDON AND RETURN ALONG THE SAME ROUTE. C38 KHAYELITSHA - QUEENSTOWN ------FROM THE TAXI RANK AT THE TREK GARAGE IN LANSDOWNE ROAD KHAYELITSHA, LEFT INTO MEW WAY, LEFT ONTO R300, ONTO N1, ALONG N1 TO BEAUFORT WEST, INTO DONKIN STREET, RIGHT INTO VOORTREKKER STREET, INTO R61, ALONG R61 TO ABERDEEN, LEFT ONTO R57 TO GRAAFF REINET, THEN ALONG THE R61 TO QUEENSTOWN, RIGHT INTO ROBERTSON ROAD, RIGHT INTO CALDERWOOD STREET TO TAXI RANK IN CALDERWOOD STREET QUEENSTOWN AND RETURN ALONG THE SAME ROUTE. F55 KHAYELITSHA - KING WILLIAMSTOWN _____ FROM TAXI RANK AT THE TREK GARAGE IN KHAYELITSHA, INTO LANSDOWNE ROAD, LEFT INTO MEW WAY, RIGHT ONTO N2, ALONG N2 TO KING WILLIAMSTOWN AND RETURN ALONG THE SAME ROUTE. L79 KHAYELITSHA - LADY FRERE FROM TAXI RANK AT THE TREK GARAGE IN LANSDOWNE ROAD KHAYELITSHA, LEFT INTO MEW WAY, LEFT ONTO R300, ONTO N1 ALONG N1 TO BEAUFORT WEST INTO DONKIN STREET, RIGHT INTO VOORTREKKER STREET, INTO R61, ALONG R61 TO ABERDEEN, LEFT ONTO R57 TO GRAAF REINET, THEN ALONG THE R61 TO QUEENSTOWN, STRAIGHT TO LADY FRERE AND RETURN THE SAME ROUTE. E9 KHAYELITSHA - EAST LONDON _____ FROM TAXI RANK AT THE TREK GARAGE IN KHAYELITSHA, INTO LANSDOWNE ROAD, LEFT INTO MEW WAY, RIGHT ONTO N2, ALONG N2 TO KING WILLIAMSTOWN, ALONG N2 TO THE AMALINDA OFF-RAMP IN EAST LONDON, PROCEED ALONG THE OFF-RAMP TO THE STOP STREET, TURN RIGHT INTO VOORTREKKER ROAD AND PROCEED ALONG VOORTREKKER ROAD WHICH BECOMES AMALINDA MAIN ROAD TO THE FRERE HOSPITAL, TURN RIGHT INTO LENNOX ROAD AND PROCEED TO THE 4 WAY STOP AT THE ORIENTAL PLAZA, PROCEED ALONG MILNER ROAD TO THE STOP STREET, TURN RIGHT INTO ST. JOHN'S ROAD TO THE ROBOT, THEN TURN LEFT INTO NORTH WEST EXPRESS WAY, PROCEED ALONG NORTH WEST EXPRESS WAY WHICH BECOMES BUFFALO STREET, TURN INTO EAST LONDON TAXI CITY RANK AND RETURN. F61 KHAYELITSHA - TELLE BRIDGE _____ FROM TAXI RANK AT TREK GARAGE IN LANSDOWNE ROAD KHAYELITSHA, LEFT INTO MEW WAY, LEFT ONTO N2, ALONG N2 TO R300, ONTO R300 TO N1, ONTO N1 TO COLESBERG, RIGHT ONTO R58 TO LADY GREY, RIGHT ONTO R393 TO STERKSPRUIT ONTO PALMIET AТ TELLE BRIDGE AND RETURN ALONG THE SAME ROUTE. KHAYELITSHA - EAST LONDON _____ FROM KHAYELITSHA, LEFT ONTO R300, ONTO N1, ALONG N1, TO BEAUFORT WEST, RIGHT INTO R61 TOWARDS GRAAF REINET, PEASTON, THROUGH JANSENVILLE, SOMERSET, BISHO, MDANTSANE, EAST LONDON AND RETURN THE SAME ROUTE. KHAYELITSHA - JOHNANNESBURG

FROM KHAYELITSHA INTO MEW WAY, RIGHT INTO N2 LEFT TO R300 ONTO N1 ALONG Ν1 TO LAINGSBURG, BEAUFORT WEST STRAIGHT INTO N1, THREE SISTER, TURN LEFT N12 VICTORIA WEST BRITSTOWN, HOPE TOWN, BLOEMHOF, KIMBERLEY, WARRENTON, HOPSTAD, VENTERSDORP, POTCHEFSTROOM, JOHANNESBURG AND RETURN. E98 KHAYELITSHA - UMTATA _____ FROM THE TAXI RANK AT THE TREK GARAGE IN LANSDOWNE ROAD KHAYELITSHA, LEFT INTO MEW WAY, LEFT ONTO R300, ONTO N1, ALONG N1 TO BEAUFORT WEST, INTO DONKIN STREET, RIGHT INTO VOORTREKKER STREET, INTO R61, ALONG R61 TO ABERDEEN, LEFT ONTO R57 TO GRAAFF REINET, THEN ALONG THE R61 TO QUEENSTOWN, RIGHT INTO ROBERTSON ROAD, RIGHT INTO CALDERWOOD STREET TO TAXI RANK IN CALDERWOOD STREET QUEENSTOWN, INTO R61 TO TAXI RANK IN UMTATA AND RETURN ALONG THE SAME ROUTE. 060 KHAYELITSHA - MDANTSANE _____ FROM KHAYELITSHA LEFT INTO MEW WAY, LEFT ONTO R300, RIGHT ONTO N1 ALONG Ν1 TO BEAUFORT WEST RIGHT ONTO R61 TO ABERDEEN, RIGHT ONTO R63 TO KEISKAMMAHOEK, PROCEED ALONG R352 TO TANDALA, LEFT ONTO N2 TO KING WILLIAMS TOWN, RIGHT INTO WELLINGTON STREET TO TAXI RANK IN KING WILLIAMS TOWN, MDANTSANE AND RETURN THE SAME ROUTE. 061 KHAYELITSHA - MDANTSANE _____ FROM KHAYELITSHA LEFT INTO MEW WAY, RIGHT ONTO N2, PAST SOMERSET WEST, GRABOUW, CALEDON, SWELLENDAM, RIVERSDALE, GEORGE, KNYSNA, HUMANSDORP, PORT ELIZABETH, GRAHAMSTOWN TO FISH RIVER NEAR PEDDIE AND RAY TO KING WILLIAMS TOWN MDANTSANE AND RETURN THE SAME ROUTE. E97 KHAYELITSHA - MDANTSANE _____ FROM TAXI RANK AT THE TREK GARAGE IN KHAYELITSHA, INTO LANSDOWNE ROAD, LEFT INTO MEW WAY, RIGHT ONTO N2, ALONG N2 TO PORT ELIZABETH, INTO R72, ALONG R72 TO TAXI RANK IN MDANTSANE AND RETURN ALONG THE SAME ROUTE SUBJECT TO THE CONDITION THAT ON THE FORWARD JOURNEY NO PASSENGERS ARE PICKED -UP AFTER LEAVING KHAYELITSHA AND ON THE RETURN JOURNEY NO PASSENGERS ARE DROPPED-OFF BEFORE REACHING KHAYELITSHA. M51 KHAYELITSHA - MATATIELE ------FROM TAXI RANK AT THE TREK GARAGE IN LANSDOWNE ROAD KHAYELITSHA, LEFT INTO MEW-WAY, LEFT ONTO R300, ONTO N1 ALONG N1 TO BEAUFORT WEST, INTO DONKIN STREET, RIGHT INTO VOORTREKKER STREET, INTO R61 TO ABERDEEN, LEFT ONTO R57 TO GRAAF REINET, LEFT ONTO N10 TO MIDDELBURG, LEFT ONTO R58 TO STEYNSBURG, MOLTENO, DORDRECHT, ELLIOT, INDWE, MACLAER, MOUNT FLETCHER STRAIGHT TO MATATIELE AND RETURN THE SAME ROUTE. E20 KHAYELITSHA - TSOLO _____ FROM TAXI RANK AT THE TREK GARAGE KHAYELITSHA, INTO LANSDOWNE ROAD, LEFT INTO MEW WAY, LEFT ONTO N2, ALONG N2, LEFT ONTO R300 TOWARDS N1, ONTO N1, ALONG N1 TO RICHMOND, RIGHT ONTO R398, ALONG R398 TO MIDDELBURG, ONTO

R56,

ALONG R56 TO INDWE, RIGHT ONTO R396, ALONG R396 TO TAXI RANK AT TSOLO AND RETURN ALONG THE SAME ROUTE.

OP.8246276. (2) HANJANA JOSEPH BONGANI JB ID NO 6408086009080. (3) DISTRICT: WYNBERG. POSTAL ADDRESS: 55790 MVUNDLA STR, KUYASA, KHAYELISHA, 7784 C/O CODETA - KHAYELITSHA CODETA KUWAIT RANK; SOLOMON, TSHUKU AVE; TRUST FUND OFFICE, SITE C; KHAYELITSHA, 7784. (4) ADDITIONAL AUTHORITY, PERMIT NO. 1749574/2 FROM HANJANA JOSEPH BONGANI JB (13 X PASSENGERS, DISTRICT: WYNBERG). (5) 1 X 13 PASSENGERS. (6) THE CONVEYANCE OF TAXI PASSENGERS. (7) AUTHORITY: Permit No. 1749574/2 473 KHAYELITSHA - SEA POINT _____ FROM TAXI RANK AT THE SITE C KHAYELITSHA, LEFT INTO LANSDOWNE ROAD TOWARDS MEW WAY, LEFT AT TRAFFIC SIGNAL AT MEW WAY, LEFT ONTO N2, PROCEED ALONG N2 WHICH BECOMES SETTLERS WAY, ALONG SETTLERS WAY, EASTERN BOULEVARD, INTO TABLE BAY BOULEVARD, RIGHT INTO WESTERN BOULEVARD, ALONG WESTERN BOULEVARD, LEFT INTO ASHSTEAD ROAD, RIGHT INTO MAIN ROAD TO REGENT STREET, RIGHT INTO QUEENSTOWN ROAD SEA POINT AND RETURN. AS FOLLOWS: INTO REGENT STREET, INTO MAIN ROAD, ALONG MAIN ROAD WHICH BECOMES SOMERSET ROAD, LEFT INTO BUITENRACHT STREET, RIGHT INTO HANS STRIJDOM AVE, LEFT INTO HEERENGRACHT, RIGHT INTO HERTZOG BOULEVARD, RIGHT INTO OSWALD PIROW STREET, RIGHT INTO EASTERN BOULEVARD, SETTLERS WAY, N2, MEW WAY, LANSDOWNE ROAD TO SITE C, KHAYELITSHA, SUBJECT TO THE CONDITION THAT PASSENGERS ARE NOT PICKED UP IN THE SEA POINT AND SUBJECT FURTHER TO THE CONDITION THAT PASSENGERS ARE ONLY PICKED UP AT TOP DECK CAPE TOWN RAILWAY STATION ON THE RETURN JOURNEY. 607 KHAYELITSHA - CAPE TOWN _____ FROM TAXI RANK AT SITE C KHAYELITSHA, RIGHT INTO HOZA STREET, LEFT INTO LANSDOWNE ROAD TOWARDS MEW WAY, LEFT AT TRAFFIC SIGNAL AT MEW WAY, LEFT ONTO N2, PROCEED ALONG N2 WHICH BECOMES SETTLERS WAY, ALONG SETTLERS WAY, INTO EASTERN BOULEVARD, LEFT INTO OSWALD PIROW STREET, RIGHT INTO TOP DECK CAPE TOWN RAILWAY STATION CAPE TOWN AND RETURN ALONG THE SAME ROUTE. D 27 KHAYELITSHA - SEA POINT _____ FROM TAXI RANK AT SITE C KHAYELITSHA, LEFT INTO LANSDOWNE ROAD, LEFT INTO MEW WAY, LEFT ONTO N2 WHICH BECOMES SETTLERS WAY, ALONG SETTLERS WAY, INTO EASTERN BOULEVARD INTO TABLE BAY BOULEVART INTO BUITENGRACHT STREET, RIGHT INTO SOMERSET ROAD, ALONG MAIN ROAD, INTO REGENT STREET SEA POINT AND RETURN AS FOLLOWS: INTO REGENT STREET, INTO MAIN ROAD, INTO SOMERSET ROAD. LEFT INTO BUITENGRACHT STREET, RIGHT INTO HERTZOG BOULEVARD, RIGHT INTO OSWALD PIROW STREET, RIGHT INTO EASTERN BOULEVARD, INTO SETTLERS WAY, MEW WAY, INTO LANSDOWNE ROAD TO TAXI RANK AT SITE C, KHAYELITSHA SUBJECT TO THE FOLLOWING CONDITIONS: (1) THAT PASSENGERS ARE NOT PICKED UP IN SEA POINT, (2) SUBJECT TO THE CONDITION THAT PASSENGERS ARE ONLY PICKED UP AT TOP DECK DCAPE TOWN CONDITION THAT NO PASSENGERS ARE SET DOWN OR PICKED-UP ON WESTERN BOULEVARD AND RETURN THE SAME ROUTE.

E79 KUWAIT - HARARE

FROM SITE C KUWAIT RANK LEFT INTO SOLOMON TSHUKU LEFT INTO MAPHONGWANA AVENUE RIGHT INTO LANSDOWNE ROAD VIA LUZUKO AND DRIFTSAND OLD FAURE ROAD BACK INTO LANSDOWNE ROAD RIGHT INTO SPINE ROAD LEFT INTO NTLAZANE ROAD RIGHT INTO STEVE BIKO ROAD LEFT INTO BUKWAYO ROAD RIGHT INTO NCUMO ROAD RIGHT INTO FUNZA STREET VIA KUYASA INTO WALTER SISULU ROAD VIA MAKAYA OSCAR MPETHA INTO TAMBO ROAD INTO BATANDWA NDONDO ROAD TO HARARE AND RETURN VIA THE SAME ROUTE. E80 KUWAIT - MAKHAZA _____ FROM SITE C KUWAIT RANK LEFT INTO SOLOMON TSHUKU LEFT INTO MAPHONGWANA AVENUE RIGHT INTO LANSDOWNE ROAD VIA LUZUKO AND DRIFTSAND OLD FAURE ROAD BACK INTO LANSDOWNE ROAD RIGHT INTO MEW WAY LEFT INTO PAMA ROAD RIGHT TNTO KUSASA ROAD RIGHT INTO MAKABENI ROAD LEFT INTO SPINE ROAD TO LWANDLE DRIVE INTO ALBERTINA SISULU INTO MONGEZI ROAD INTO LAWULO RIGHT INTO LANSDOWNE INTO TUTU AVENUE RIGHT INTO LANSDOWNE ROAD LEFT INTO LINDELA ROAD TO MAKAZA AND RETURN VIA THE SAME ROUTE. E81 KUWAIT - MACASSAR -------FROM SITE C KUWAIT RANK RIGHT INTO SOLOMON TSHUKU LEFT INTO LANSDOWNE ROAD RIGHT INTO MEW WAY LEFT INTO PAMA ROAD LEFT INTO BONGA DRIVE (M45) INTO SULANI DRIVE INTO NYATHI AVENUE INTO LANSDOWNE ROAD RIGHT INTO FUKUTHA ROAD INTO CEKETHA ROAD TO MACASSAR AND RETURN VIA THE SAME ROUTE. L80-KHAYELITSHA - WILLOWVALE _ _ _ _ _ _ _ _ _ _ _ _ _ _ _ _ _ _ FROM TAXI RANK AT THE TREK GARAGE IN LANSDOWNE ROAD KHAYELITSHA, LEFT TNTO MEW WAY, LEFT ONTO R300, ONTO N1 ALONG N1 TO BEAUFORT WEST, INTO DONKIN STREET, RIGHT INTO VOORTREKKER STREET, INTO R61, ALONG R61 TO ABERDEEN, LEFT ONTO R57 TO GRAAFF REINET, THEN ALONG THE R61 TO QUEENSTOWN, COFIMVABA, TSOMO, NGQAMAKHWE, BUTTERWORTH, IDUTYWA STRAIGHT TO WILLOWVALE AND RETURN. L80-KHAYELITSHA - WILLOWVALE _____ FROM TAXI RANK AT THE TREK GARAGE IN LANSDOWNE ROAD KHAYELITSHA, LEFT INTO MEW WAY, LEFT ONTO R300, ONTO N1 ALONG N1 TO BEAUFORT WEST, INTO DONKIN STREET, RIGHT INTO VOORTREKKER STREET, INTO R61, ALONG R61 TO ABERDEEN, LEFT ONTO R57 TO GRAAFF REINET, THEN ALONG THE R61 TO QUEENSTOWN, COFIMVABA, TSOMO, NGQAMAKHWE, BUTTERWORTH, IDUTYWA STRAIGHT TO WILLOWVALE AND RETURN. 537 KHAYELITSHA - EAST LONDON _____ FROM THE TREK GARAGE IN LANSDOWNE ROAD KHAYELITSHA, LEFT INTO MEW WAY, LEFT ONTO N2, LEFT ONTO R300, ONTO N1, ALONG N1 UNTIL BEAUFORT WEST, RIGHT INTO R61, ALONG R61 TOWARDS GRAAFF REINETTE, TURN RIGHT TO PORT ELIZABETH,

THROUGH JANSENVILLE, SOMERSET EAST, ADELAIDE, FORT BEAUFORT, MADALA, ALICE. KING WILLIAMS TOWN TO EAST LONDON AND RETURN ALONG THE SAME ROUTE. C38-KHAYELITSHA - QUEENSTOWN _____ FROM THE TAXI RANK AT THE TREK GARAGE IN LANSDOWNE ROAD KHAYELITSHA, LEFT INTO MEW WAY, LEFT ONTO R300, ONTO N1, ALONG N1 TO BEAUFORT WEST, INTO DONKIN STREET, RIGHT INTO VOORTREKKER STREET, INTO R61, ALONG R61 TO ABERDEEN, LEFT ONTO R57 TO GRAAFF REINET, THEN ALONG THE R61 TO OUEENSTOWN, RIGHT INTO ROBERTSON ROAD, RIGHT INTO CALDERWOOD STREET TO TAXI RANK IN CALDERWOOD STREET QUEENSTOWN AND RETURN ALONG THE SAME ROUTE. F55-KHAYELITSHA - KING WILLIAMSTOWN _____ FROM TAXI RANK AT THE TREK GARAGE IN KHAYELITSHA, INTO LANSDOWNE ROAD, LEFT INTO MEW WAY, RIGHT ONTO N2, ALONG N2 TO KING WILLIAMSTOWN AND RETURN ALONG THE SAME ROUTE. L79-KHAYELITSHA - LADY FRERE _____ FROM TAXI RANK AT THE TREK GARAGE IN LANSDOWNE ROAD KHAYELITSHA, LEFT INTO MEW WAY, LEFT ONTO R300, ONTO N1 ALONG N1 TO BEAUFORT WEST INTO DONKIN STREET, RIGHT INTO VOORTREKKER STREET, INTO R61, ALONG R61 TO ABERDEEN, LEFT ONTO R57 TO GRAAF REINET, THEN ALONG THE R61 TO QUEENSTOWN, STRAIGHT TO LADY FRERE AND RETURN THE SAME ROUTE. E9-KHAYELITSHA - EAST LONDON _____ FROM TAXI RANK AT THE TREK GARAGE IN KHAYELITSHA, INTO LANSDOWNE ROAD, LEFT INTO MEW WAY, RIGHT ONTO N2, ALONG N2 TO KING WILLIAMSTOWN, ALONG N2 TO THE AMALINDA OFF-RAMP IN EAST LONDON, PROCEED ALONG THE OFF-RAMP TO THE STOP STREET, TURN RIGHT INTO VOORTREKKER ROAD AND PROCEED ALONG VOORTREKKER ROAD WHICH BECOMES AMALINDA MAIN ROAD TO THE FRERE HOSPITAL, TURN RIGHT INTO LENNOX ROAD AND PROCEED TO THE 4 WAY STOP AT THE ORIENTAL PLAZA, PROCEED ALONG MILNER ROAD TO THE STOP STREET, TURN RIGHT INTO ST. JOHN'S ROAD TO THE ROBOT, THEN TURN LEFT INTO NORT WEST EXPRESS WAY, PROCEED ALONG NORTH WEST EXPRESS WAY WHICH BECOMES BUFFALO STREET, TURN INTO EAST LONDON TAXI CITY RANK AND RETURN. E98-KHAYELITSHA - UMTATA _____ FROM THE TAXI RANK AT THE TREK GARAGE IN LANSDOWNE ROAD KHAYELITSHA, LEFT INTO MEW WAY, LEFT ONTO R300, ONTO N1, ALONG N1 TO BEAUFORT WEST, INTO DONKIN STREET, RIGHT INTO VOORTREKKER STREET, INTO R61, ALONG R61 TO ABERDEEN, LEFT ONTO R57 TO GRAAFF REINET, THEN ALONG THE R61 TO OUEENSTOWN, RIGHT INTO ROBERTSON ROAD, RIGHT INTO CALDERWOOD STREET TO TAXI RANK IN CALDERWOOD STREET QUEENSTOWN, INTO R61 TO TAXI RANK IN UMTATA AND RETURN ALONG THE SAME ROUTE. 060-KHAYELITSHA - MDANTSANE _____ FROM KHAYELITSHA LEFT INTO MEW WAY, LEFT ONTO R300, RIGHT ONTO N1 ALONG Ν1

TO BEAUFORT WEST RIGHT ONTO R61 TO ABERDEEN, RIGHT ONTO R63 TO

KEISKAMMAHOEK, PROCEED ALONG R352 TO TANDALA, LEFT ONTO N2 TO KING WILLIAMS TOWN, RIGHT INTO WELLINGTON STREET TO TAXI RANK IN KING WILLIAMS TOWN, MDANTSANE AND RETURN THE SAME ROUTE. 061-KHAYELITSHA - MDANTSANE _____ FROM KHAYELITSHA LEFT INTO MEW WAY, RIGHT ONTO N2, PAST SOMERSET WEST, GRABOUW, CALEDON, SWELLENDAM, RIVERSDALE, GEORGE, KNYSNA, HUMANSDORP, PORT ELIZABETH, GRAHAMSTOWN TO FISH RIVER NEAR PEDDIE AND RAY TO KING WILLIAMS TOWN MDANTSANE AND RETURN THE SAME ROUTE. E97-KHAYELITSHA - MDANTSANE _____ FROM TAXI RANK AT THE TREK GARAGE IN KHAYELITSHA, INTO LANSDOWNE ROAD, LEFT INTO MEW WAY, RIGHT ONTO N2, ALONG N2 TO PORT ELIZABETH, INTO R72, ALONG R72 TO TAXI RANK IN MDANTSANE AND RETURN ALONG THE SAME ROUTE SUBJECT TO THE CONDITION THAT ON THE FORWARD JOURNEY NO PASSENGERS ARE PICKED -UP AFTER LEAVING KHAYELITSHA AND ON THE RETURN JOURNEY NO PASSENGERS ARE DROPPED-OFF BEFORE REACHING KHAYELITSHA. M51-KHAYELITSHA - MATATIELE _____ FROM TAXI RANK AT THE TREK GARAGE IN LANSDOWNE ROAD KHAYELITSHA, LEFT TNTO MEW-WAY, LEFT ONTO R300, ONTO N1 ALONG N1 TO BEAUFORT WEST, INTO DONKIN STREET, RIGHT INTO VOORTREKKER STREET, INTO R61 TO ABERDEEN, LEFT ONTO R57 TO GRAAF REINET, LEFT ONTO N10 TO MIDDELBURG, LEFT ONTO R58 TO STEYNSBURG, MOLTENO, DORDRECHT, ELLIOT, INDWE, MACLAER, MOUNT FLETCHER STRAIGHT TO MATATIELE AND RETURN THE SAME ROUTE. E20-KHAYELITSHA - TSOLO -------FROM TAXI RANK AT THE TREK GARAGE KHAYELITSHA, INTO LANSDOWNE ROAD, LEFT INTO MEW WAY, LEFT ONTO N2, ALONG N2, LEFT ONTO R300 TOWARDS N1, ONTO N1, ALONG N1 TO RICHMOND, RIGHT ONTO R398, ALONG R398 TO MIDDELBURG, ONTO R56, ALONG R56 TO INDWE, RIGHT ONTO R396, ALONG R396 TO TAXI RANK AT TSOLO AND RETURN ALONG THE SAME ROUTE. F61-KHAYELITSHA - TELLE BRIDGE FROM TAXI RANK AT TREK GARAGE IN LANSDOWNE ROAD KHAYELITSHA, LEFT INTO MEW WAY, LEFT ONTO N2, ALONG N2 TO R300, ONTO R300 TO N1, ONTO N1 TO COLESBERG, RIGHT ONTO R58 TO LADY GREY, RIGHT ONTO R393 TO STERKSPRUIT ONTO PALMIET ΑT TELLE BRIDGE AND RETURN ALONG THE SAME ROUTE. KHAYELITSHA - EAST LONDON _____ FROM KHAYELITSHA, LEFT ONTO R300, ONTO N1, ALONG N1, TO BEAUFORT WEST, RIGHT INTO R61 TOWARDS GRAAF REINET, PEASTON, THROUGH JANSENVILLE, SOMERSET, BISHO, MDANTSANE, EAST LONDON AND RETURN THE SAME ROUTE. KHAYELITSHA - JOHNANNESBURG FROM KHAYELITSHA INTO MEW WAY, RIGHT INTO N2 LEFT TO R300 ONTO N1 ALONG Ν1

TO LAINGSBURG, BEAUFORT WEST STRAIGHT INTO N1, THREE SISTER, TURN LEFT N12 VICTORIA WEST BRITSTOWN, HOPE TOWN, BLOEMHOF, KIMBERLEY, WARRENTON, HOPSTAD, VENTERSDORP, POTCHEFSTROOM, JOHANNESBURG AND RETURN. OP.8246278. (2) MPOZA MZIMKULU VICTOR MV ID NO 5001175636086. (3) DISTRICT: WYNBERG. POSTAL ADDRESS: 9 MQHAYI STREET, LANGA, 7455 C/O CODETA - KHAYELITSHA CODETA KUWAIT RANK; SOLOMON, TSHUKU AVE; TRUST FUND OFFICE, SITE C; KHAYELITSHA, 7784. (4) ADDITIONAL AUTHORITY, PERMIT NO. 1754968/1 FROM MPOZA MZIMKULU VICTOR MV (15 X PASSENGERS, DISTRICT: WYNBERG). (5) 1 X 15 PASSENGERS. (6) THE CONVEYANCE OF TAXI PASSENGERS. (7) AUTHORITY: Permit No. 1754968/1 607 KHAYELITSHA - CAPE TOWN _____ FROM TAXI RANK AT SITE C, KHAYELITSHA, RIGHT INTO HOZA STREET, LEFT INTO LANSDOWNE ROAD TOWARDS MEW WAY, LEFT AT TRAFFIC SIGNAL AT MEW WAY, LEFT ONTO N2, PROCEED ALONG N2 WHICH BECOMES SETTLERS WAY, ALONG SETTLERS WAY, INTO EASTERN BOULEVARD, LEFT INTO OSWALD PIROW STREET, RIGHT INTO TOP DECK CAPE TOWN RAILWAY STATION CAPE TOWN AND RETURN ALONG THE SAME ROUTE SUBJECT TO THE CONDITION THAT ON THE FORWARD JOURNEY NO PASSENGERS ARE PICKED-UP OR SET DOWN AFTER THE VEHICLE HAS LEFT KHAYELITSHA AND ONLY DROPPED-OFF AT TOP DECK CAPE TOWN RAILWAY STATION AND ON THE RETURN JOURNEY NO PASSENGERS BE PICKED-UP AFTER LEAVING TOP DECK CAPE TOWN RAILWAY STATION AND ONLY DROPPED-OFF AFTER REACHING KHAYELITSHA. INTO SETTLERS WAY, INTO MEW WAY, INTO LANSDOWNE ROAD TO TAXI RANK AT SITE С KHAYELITSHA SUBJECT TO THE FOLLOWING CONDITION: 1) THAT PASSENGERS ARE NOT PICKED UP IN SEA POINT, 2) SUBJECT TO THE CONDITION THAT PASSENGERS ARE ONLY PICKED UP AT TOP DECK CAPE TOWN RAILWAY STATION ON THE RETURN JOURNEY AND 3) SUBJECT TO THE CONDITION THAT NO PASSENGERS ARE SET DOWN OR PICKED-UP ON WESTERN BOULEVARD. E 79: KUWAIT- HARARE _____ FROM SUTE C KUWAIT RANK LEFT INTO SOLOMON TSHUKU LEFT INTO MAPHONGWANA AVENUE INTO LANSDOWNE ROAD VIA LUZUKO AND DRIFTSANDS OLD FAURE ROAD BACK INTO LANSDOWNE ROAD RIGHT INTO SPINE ROAD LEFT INTO NTLAZANE ROAD RIGHT INTO STEVE BIKO ROAD LEFT INTO BUKWAYO ROAD RIGHT INTO NCUMO ROAD RIGHT INTO FUNZA STREET VIA KUYASA INTO WALTRE SISULU ROAD VIA MAKAYA OSCAR MPETHA INTO TAMBO ROAD INTO BATANDWA NDONDO ROAD TO HARARE AND RETURN VIA THE SAME ROUTE. E 80:KUWAIT - MAKAYA _____ FROM SITE C KUWAIT RANK LEFT INTO SOLOMON YTSHUKU LEFT INTO MAPHONGWANA AVENUE RIGHT INTO LANSDOWNE ROAD VIA LUZUKO AND DRIFTSANDS OLD FAURE ROAD BACK INTO LANSDOWNE ROAD RIGHT INTO MEW WAY LEFT INTO PAMA ROAD RIGHT TNTO KUSASA ROAD RIGTH INTO MAKABENI ROAD LEFT INTO SPINE ROAD INTO LWANDLE DRIVE INTO ALBERTINA SISULU INTO MONGEZI ROAD INTO LAWULO RIGHT INTO LANSDOWNE INTO TUTU AVENUE RIGTH INTO LANSDOWNE ROAD LEFT INTO LINDELA ROAD TO MAKAZA AND RETURN VIA THE SAME ROUTE.

E81: KUWAIT- MACASSRA . _ _ _ _ _ _ _ _ _ _ FROM SITE C KUWAIT RANK RIGHT INTO SOLOMON TSHUKU LEFT INTO LANSDOWNE ROAD RIGHT INTO MEW WAY LEFT INTO PAMA ROAD LEFT INTO BONGA DRIVE (M45) INTO SULANI DRIVE INTO NYATHI AVENUE INTO LANSDOWNE ROAD RIGHT INTO FUKUTHA ROAD INTO CEKETHA ROAD TO MACASSRA AND RETURN VIA THE SAME ROUTE. ADDITIONAL AUTHORITY _____ L80 KHAYELITSHA - WILLOWVALE FROM TAXI RANK AT THE TREK GARAGE IN LANSDOWNE ROAD KHAYELITSHA, LEFT INTO MEW WAY, LEFT ONTO R300, ONTO N1 ALONG N1 TO BEAUFORT WEST, INTO DONKIN STREET, RIGHT INTO VOORTREKKER STREET, INTO R61, ALONG R61 TO ABERDEEN, LEFT ONTO R57 TO GRAAFF REINET, THEN ALONG THE R61 TO QUEENSTOWN, COFIMVABA, TSOMO, NGQAMAKHWE, BUTTERWORTH, IDUTYWA STRAIGHT TO WILLOWVALE AND RETURN. 537 KHAYELITSHA - EAST LONDON _____ FROM THE TREK GARAGE IN LANSDOWNE ROAD KHAYELITSHA, LEFT INTO MEW WAY, LEFT ONTO N2, LEFT ONTO R300, ONTO N1, ALONG N1 UNTIL BEAUFORT WEST, RIGHT INTO R61, ALONG R61 TOWARDS GRAAFF REINETTE, TURN RIGHT TO PORT ELIZABETH, THROUGH JANSENVILLE, SOMERSET EAST, ADELAIDE, FORT BEAUFORT, MADALA, ALICE, KING WILLIAMS TOWN TO EAST LONDON AND RETURN ALONG THE SAME ROUTE. C38 KHAYELITSHA - QUEENSTOWN _____ FROM THE TAXI RANK AT THE TREK GARAGE IN LANSDOWNE ROAD KHAYELITSHA, LEFT INTO MEW WAY, LEFT ONTO R300, ONTO N1, ALONG N1 TO BEAUFORT WEST, INTO DONKIN STREET, RIGHT INTO VOORTREKKER STREET, INTO R61, ALONG R61 TO ABERDEEN, LEFT ONTO R57 TO GRAAFF REINET, THEN ALONG THE R61 TO QUEENSTOWN, RIGHT INTO ROBERTSON ROAD, RIGHT INTO CALDERWOOD STREET TO TAXI RANK IN CALDERWOOD STREET QUEENSTOWN AND RETURN ALONG THE SAME ROUTE. F55 KHAYELITSHA - KING WILLIAMSTOWN _____ FROM TAXI RANK AT THE TREK GARAGE IN KHAYELITSHA, INTO LANSDOWNE ROAD, LEFT INTO MEW WAY, RIGHT ONTO N2, ALONG N2 TO KING WILLIAMSTOWN AND RETURN ALONG THE SAME ROUTE. L79 KHAYELITSHA - LADY FRERE -------FROM TAXI RANK AT THE TREK GARAGE IN LANSDOWNE ROAD KHAYELITSHA, LEFT TNTO MEW WAY, LEFT ONTO R300, ONTO N1 ALONG N1 TO BEAUFORT WEST INTO DONKIN STREET, RIGHT INTO VOORTREKKER STREET, INTO R61, ALONG R61 TO ABERDEEN, LEFT ONTO R57 TO GRAAF REINET, THEN ALONG THE R61 TO QUEENSTOWN, STRAIGHT TO LADY FRERE AND RETURN THE SAME ROUTE. E9 KHAYELITSHA - EAST LONDON _____ FROM TAXI RANK AT THE TREK GARAGE IN KHAYELITSHA, INTO LANSDOWNE ROAD, LEFT

No. 35418 85

INTO MEW WAY, RIGHT ONTO N2, ALONG N2 TO KING WILLIAMSTOWN, ALONG N2 TO THE AMALINDA OFF-RAMP IN EAST LONDON, PROCEED ALONG THE OFF-RAMP TO THE STOP STREET, TURN RIGHT INTO VOORTREKKER ROAD AND PROCEED ALONG VOORTREKKER ROAD WHICH BECOMES AMALINDA MAIN ROAD TO THE FRERE HOSPITAL, TURN RIGHT INTO LENNOX ROAD AND PROCEED TO THE 4 WAY STOP AT THE ORIENTAL PLAZA, PROCEED ALONG MILNER ROAD TO THE STOP STREET, TURN RIGHT INTO ST. JOHN'S ROAD TO THE ROBOT, THEN TURN LEFT INTO NORTH WEST EXPRESS WAY, PROCEED ALONG NORTH WEST EXPRESS WAY WHICH BECOMES BUFFALO STREET, TURN INTO EAST LONDON TAXI CITY RANK AND RETURN. E98 KHAYELITSHA - UMTATA _____ FROM THE TAXI RANK AT THE TREK GARAGE IN LANSDOWNE ROAD KHAYELITSHA, LEFT INTO MEW WAY, LEFT ONTO R300, ONTO N1, ALONG N1 TO BEAUFORT WEST, INTO DONKIN STREET, RIGHT INTO VOORTREKKER STREET, INTO R61, ALONG R61 TO ABERDEEN, LEFT ONTO R57 TO GRAAFF REINET, THEN ALONG THE R61 TO QUEENSTOWN, RIGHT INTO ROBERTSON ROAD, RIGHT INTO CALDERWOOD STREET TO TAXI RANK IN CALDERWOOD STREET QUEENSTOWN, INTO R61 TO TAXI RANK IN UMTATA AND RETURN ALONG THE SAME ROUTE. 060 KHAYELITSHA - MDANTSANE FROM KHAYELITSHA LEFT INTO MEW WAY, LEFT ONTO R300, RIGHT ONTO N1 ALONG N1 TO BEAUFORT WEST RIGHT ONTO R61 TO ABERDEEN, RIGHT ONTO R63 TO KEISKAMMAHOEK, PROCEED ALONG R352 TO TANDALA, LEFT ONTO N2 TO KING WILLIAMS TOWN, RIGHT INTO WELLINGTON STREET TO TAXI RANK IN KING WILLIAMS TOWN, MDANTSANE AND RETURN THE SAME ROUTE. 061 KHAYELITSHA - MDANTSANE ------FROM KHAYELITSHA LEFT INTO MEW WAY, RIGHT ONTO N2, PAST SOMERSET WEST, GRABOUW, CALEDON, SWELLENDAM, RIVERSDALE, GEORGE, KNYSNA, HUMANSDORP, PORT ELIZABETH, GRAHAMSTOWN TO FISH RIVER NEAR PEDDIE AND RAY TO KING WILLIAMS TOWN MDANTSANE AND RETURN THE SAME ROUTE. E97 KHAYELITSHA - MDANTSANE _____ FROM TAXI RANK AT THE TREK GARAGE IN KHAYELITSHA, INTO LANSDOWNE ROAD, LEFT INTO MEW WAY, RIGHT ONTO N2, ALONG N2 TO PORT ELIZABETH, INTO R72, ALONG R72 TO TAXI RANK IN MDANTSANE AND RETURN ALONG THE SAME ROUTE SUBJECT TO THE CONDITION THAT ON THE FORWARD JOURNEY NO PASSENGERS ARE PICKED -UP AFTER LEAVING KHAYELITSHA AND ON THE RETURN JOURNEY NO PASSENGERS ARE DROPPED-OFF BEFORE REACHING KHAYELITSHA. M51 KHAYELITSHA - MATATIELE ------FROM TAXI RANK AT THE TREK GARAGE IN LANSDOWNE ROAD KHAYELITSHA, LEFT TNTO MEW-WAY, LEFT ONTO R300, ONTO N1 ALONG N1 TO BEAUFORT WEST, INTO DONKIN STREET, RIGHT INTO VOORTREKKER STREET, INTO R61 TO ABERDEEN, LEFT ONTO R57 TO GRAAF REINET, LEFT ONTO N10 TO MIDDELBURG, LEFT ONTO R58 TO STEYNSBURG, MOLTENO, DORDRECHT, ELLIOT, INDWE, MACLAER, MOUNT FLETCHER STRAIGHT TO MATATIELE AND RETURN THE SAME ROUTE. E20 KHAYELITSHA - TSOLO

FROM TAXI RANK AT THE TREK GARAGE KHAYELITSHA, INTO LANSDOWNE ROAD, LEFT INTO MEW WAY, LEFT ONTO N2, ALONG N2, LEFT ONTO R300 TOWARDS N1, ONTO N1, ALONG N1 TO RICHMOND, RIGHT ONTO R398, ALONG R398 TO MIDDELBURG, ONTO R56, ALONG R56 TO INDWE, RIGHT ONTO R396, ALONG R396 TO TAXI RANK AT TSOLO AND RETURN ALONG THE SAME ROUTE. F61 KHAYELITSHA - TELLE BRIDGE ------FROM TAXI RANK AT TREK GARAGE IN LANSDOWNE ROAD KHAYELITSHA, LEFT INTO MEW WAY, LEFT ONTO N2, ALONG N2 TO R300, ONTO R300 TO N1, ONTO N1 TO COLESBERG, RIGHT ONTO R58 TO LADY GREY, RIGHT ONTO R393 TO STERKSPRUIT ONTO PALMIET AТ TELLE BRIDGE AND RETURN ALONG THE SAME ROUTE. KHAYELITSHA - EAST LONDON -----FROM KHAYELITSHA, LEFT ONTO R300, ONTO N1, ALONG N1, TO BEAUFORT WEST, RIGHT INTO R61 TOWARDS GRAAF REINET, PEASTON, THROUGH JANSENVILLE, SOMERSET, BISHO, MDANTSANE, EAST LONDON AND RETURN THE SAME ROUTE. KHAYELITSHA - JOHNANNESBURG _____ FROM KHAYELITSHA INTO MEW WAY, RIGHT INTO N2 LEFT TO R300 ONTO N1 ALONG Ν1 TO LAINGSBURG, BEAUFORT WEST STRAIGHT INTO N1, THREE SISTER, TURN LEFT N12 VICTORIA WEST BRITSTOWN, HOPE TOWN, BLOEMHOF, KIMBERLEY, WARRENTON, HOPSTAD, VENTERSDORP, POTCHEFSTROOM, JOHANNESBURG AND RETURN. OP.8246279. (2) MPOZA MZIMKULU VICTOR MV ID NO 5001175636086. (3) DISTRICT: WYNBERG. POSTAL ADDRESS: 9 MQHAYI STREET, LANGA, 7455 C/O CODETA - KHAYELITSHA CODETA KUWAIT RANK; SOLOMON, TSHUKU AVE; TRUST FUND OFFICE, SITE C; KHAYELITSHA, 7784. (4) ADDITIONAL AUTHORITY, PERMIT NO. 1754967/2 FROM MPOZA MZIMKULU VICTOR MV (15 X PASSENGERS, DISTRICT: WYNBERG). (5) 1 X 15 PASSENGERS. (6) THE CONVEYANCE OF OTHER. (7) AUTHORITY: Permit No. 1754967/2 607 KHAYELITSHA - CAPE TOWN _____ FROM TAXI RANK AT SITE C, KHAYELITSHA, RIGHT INTO HOZA STREET, LEFT INTO LANSDOWNE ROAD TOWARDS MEW WAY, LEFT AT TRAFFIC SIGNAL AT MEW WAY, LEFT ONTO N2, PROCEED ALONG N2 WHICH BECOMES SETTLERS WAY, ALONG SETTLERS WAY, INTO EASTERN BOULEVARD, LEFT INTO OSWALD PIROW STREET, RIGHT INTO TOP DECK CAPE TOWN RAILWAY STATION CAPE TOWN AND RETURN ALONG THE SAME ROUTE SUBJECT TO THE CONDITION THAT ON THE FORWARD JOURNEY NO PASSENGERS ARE PICKED-UP OR SET DOWN AFTER THE VEHICLE HAS LEFT KHAYELITSHA AND ONLY DROPPED-OFF AT TOP DECK CAPE TOWN RAILWAY STATION AND ON THE RETURN JOURNEY NO PASSENGERS BE PICKED-UP AFTER LEAVING TOP DECK CAPE TOWN RAILWAY STATION AND ONLY DROPPED-OFF AFTER REACHING KHAYELITSHA. INTO SETTLERS WAY, INTO MEW WAY, INTO LANSDOWNE ROAD TO TAXI RANK AT SITE KHAYELITSHA SUBJECT TO THE FOLLOWING CONDITION: 1) THAT PASSENGERS ARE NOT

No. 35418 87

PICKED UP IN SEA POINT, 2) SUBJECT TO THE CONDITION THAT PASSENGERS ARE ONLY PICKED UP AT TOP DECK CAPE TOWN RAILWAY STATION ON THE RETURN JOURNEY AND 3) SUBJECT TO THE CONDITION THAT NO PASSENGERS ARE SET DOWN OR PICKED-UP ON WESTERN BOULEVARD. E 79:KUWAIT- HARARE _____ FROM SUTE C KUWAIT RANK LEFT INTO SOLOMON TSHUKU LEFT INTO MAPHONGWANA AVENUE INTO LANSDOWNE ROAD VIA LUZUKO AND DRIFTSANDS OLD FAURE ROAD BACK INTO LANSDOWNE ROAD RIGHT INTO SPINE ROAD LEFT INTO NTLAZANE ROAD RIGHT INTO STEVE BIKO ROAD LEFT INTO BUKWAYO ROAD RIGHT INTO NCUMO ROAD RIGHT INTO FUNZA STREET VIA KUYASA INTO WALTRE SISULU ROAD VIA MAKAYA OSCAR MPETHA INTO TAMBO ROAD INTO BATANDWA NDONDO ROAD TO HARARE AND RETURN VIA THE SAME ROUTE. E 80:KUWAIT - MAKAYA -----FROM SITE C KUWAIT RANK LEFT INTO SOLOMON YTSHUKU LEFT INTO MAPHONGWANA AVENUE RIGHT INTO LANSDOWNE ROAD VIA LUZUKO AND DRIFTSANDS OLD FAURE ROAD BACK INTO LANSDOWNE ROAD RIGHT INTO MEW WAY LEFT INTO PAMA ROAD RIGHT INTO KUSASA ROAD RIGTH INTO MAKABENI ROAD LEFT INTO SPINE ROAD INTO LWANDLE DRIVE INTO ALBERTINA SISULU INTO MONGEZI ROAD INTO LAWULO RIGHT INTO LANSDOWNE INTO TUTU AVENUE RIGTH INTO LANSDOWNE ROAD LEFT INTO LINDELA ROAD TO MAKAZA AND RETURN VIA THE SAME ROUTE. E 81:KUWAIT- MACASSRA _____ FROM SITE C KUWAIT RANK RIGHT INTO SOLOMON TSHUKU LEFT INTO LANSDOWNE ROAD RIGHT INTO MEW WAY LEFT INTO PAMA ROAD LEFT INTO BONGA DRIVE (M45) INTO SULANI DRIVE INTO NYATHI AVENUE INTO LANSDOWNE ROAD RIGHT INTO FUKUTHA ROAD INTO CEKETHA ROAD TO MACASSRA AND RETURN VIA THE SAME ROUTE. ADDITIONAL AUTHORITY _____ L80 KHAYELITSHA - WILLOWVALE _____ FROM TAXI RANK AT THE TREK GARAGE IN LANSDOWNE ROAD KHAYELITSHA, LEFT INTO MEW WAY, LEFT ONTO R300, ONTO N1 ALONG N1 TO BEAUFORT WEST, INTO DONKIN STREET, RIGHT INTO VOORTREKKER STREET, INTO R61, ALONG R61 TO ABERDEEN, LEFT ONTO R57 TO GRAAFF REINET, THEN ALONG THE R61 TO QUEENSTOWN, COFIMVABA, TSOMO, NGQAMAKHWE, BUTTERWORTH, IDUTYWA STRAIGHT TO WILLOWVALE AND RETURN. 537 KHAYELITSHA - EAST LONDON FROM THE TREK GARAGE IN LANSDOWNE ROAD KHAYELITSHA, LEFT INTO MEW WAY, LEFT ONTO N2, LEFT ONTO R300, ONTO N1, ALONG N1 UNTIL BEAUFORT WEST, RIGHT TNTO R61, ALONG R61 TOWARDS GRAAFF REINETTE, TURN RIGHT TO PORT ELIZABETH, THROUGH JANSENVILLE, SOMERSET EAST, ADELAIDE, FORT BEAUFORT, MADALA, ALICE. KING WILLIAMS TOWN TO EAST LONDON AND RETURN ALONG THE SAME ROUTE. C38 KHAYELITSHA - QUEENSTOWN _____ FROM THE TAXI RANK AT THE TREK GARAGE IN LANSDOWNE ROAD KHAYELITSHA, LEFT

INTO MEW WAY, LEFT ONTO R300, ONTO N1, ALONG N1 TO BEAUFORT WEST, INTO DONKIN STREET, RIGHT INTO VOORTREKKER STREET, INTO R61, ALONG R61 TO ABERDEEN, LEFT ONTO R57 TO GRAAFF REINET, THEN ALONG THE R61 TO QUEENSTOWN, RIGHT INTO ROBERTSON ROAD, RIGHT INTO CALDERWOOD STREET TO TAXI RANK IN CALDERWOOD STREET QUEENSTOWN AND RETURN ALONG THE SAME ROUTE. F55 KHAYELITSHA - KING WILLIAMSTOWN FROM TAXI RANK AT THE TREK GARAGE IN KHAYELITSHA, INTO LANSDOWNE ROAD, LEFT INTO MEW WAY, RIGHT ONTO N2, ALONG N2 TO KING WILLIAMSTOWN AND RETURN ALONG THE SAME ROUTE. L79 KHAYELITSHA - LADY FRERE _____ FROM TAXI RANK AT THE TREK GARAGE IN LANSDOWNE ROAD KHAYELITSHA, LEFT TNTO MEW WAY, LEFT ONTO R300, ONTO N1 ALONG N1 TO BEAUFORT WEST INTO DONKIN STREET, RIGHT INTO VOORTREKKER STREET, INTO R61, ALONG R61 TO ABERDEEN, LEFT ONTO R57 TO GRAAF REINET, THEN ALONG THE R61 TO QUEENSTOWN, STRAIGHT TO LADY FRERE AND RETURN THE SAME ROUTE. E9 KHAYELITSHA - EAST LONDON _____ FROM TAXI RANK AT THE TREK GARAGE IN KHAYELITSHA, INTO LANSDOWNE ROAD, LEFT INTO MEW WAY, RIGHT ONTO N2, ALONG N2 TO KING WILLIAMSTOWN, ALONG N2 TO THE AMALINDA OFF-RAMP IN EAST LONDON, PROCEED ALONG THE OFF-RAMP TO THE STOP STREET, TURN RIGHT INTO VOORTREKKER ROAD AND PROCEED ALONG VOORTREKKER ROAD WHICH BECOMES AMALINDA MAIN ROAD TO THE FRERE HOSPITAL, TURN RIGHT INTO LENNOX ROAD AND PROCEED TO THE 4 WAY STOP AT THE ORIENTAL PLAZA, PROCEED ALONG MILNER ROAD TO THE STOP STREET, TURN RIGHT INTO ST. JOHN'S ROAD TO THE ROBOT, THEN TURN LEFT INTO NORTH WEST EXPRESS WAY, PROCEED ALONG NORTH WEST EXPRESS WAY WHICH BECOMES BUFFALO STREET, TURN INTO EAST LONDON TAXI CITY RANK AND RETURN. E98 KHAYELITSHA - UMTATA _____ FROM THE TAXI RANK AT THE TREK GARAGE IN LANSDOWNE ROAD KHAYELITSHA, LEFT INTO MEW WAY, LEFT ONTO R300, ONTO N1, ALONG N1 TO BEAUFORT WEST, INTO DONKIN STREET, RIGHT INTO VOORTREKKER STREET, INTO R61, ALONG R61 TO ABERDEEN, LEFT ONTO R57 TO GRAAFF REINET, THEN ALONG THE R61 TO QUEENSTOWN, RIGHT INTO ROBERTSON ROAD, RIGHT INTO CALDERWOOD STREET TO TAXI RANK IN CALDERWOOD STREET QUEENSTOWN, INTO R61 TO TAXI RANK IN UMTATA AND RETURN ALONG THE SAME ROUTE. 060 KHAYELITSHA - MDANTSANE -----FROM KHAYELITSHA LEFT INTO MEW WAY, LEFT ONTO R300, RIGHT ONTO N1 ALONG N1 TO BEAUFORT WEST RIGHT ONTO R61 TO ABERDEEN, RIGHT ONTO R63 TO KEISKAMMAHOEK, PROCEED ALONG R352 TO TANDALA, LEFT ONTO N2 TO KING WILLIAMS TOWN, RIGHT INTO WELLINGTON STREET TO TAXI RANK IN KING WILLIAMS TOWN, MDANTSANE AND RETURN THE SAME ROUTE. 061 KHAYELITSHA - MDANTSANE -------FROM KHAYELITSHA LEFT INTO MEW WAY, RIGHT ONTO N2, PAST SOMERSET WEST,

GRABOUW, CALEDON, SWELLENDAM, RIVERSDALE, GEORGE, KNYSNA, HUMANSDORP, PORT ELIZABETH, GRAHAMSTOWN TO FISH RIVER NEAR PEDDIE AND RAY TO KING WILLIAMS TOWN MDANTSANE AND RETURN THE SAME ROUTE. E97 KHAYELITSHA - MDANTSANE ------FROM TAXI RANK AT THE TREK GARAGE IN KHAYELITSHA, INTO LANSDOWNE ROAD, LEFT INTO MEW WAY, RIGHT ONTO N2, ALONG N2 TO PORT ELIZABETH, INTO R72, ALONG R72 TO TAXI RANK IN MDANTSANE AND RETURN ALONG THE SAME ROUTE SUBJECT TO THE CONDITION THAT ON THE FORWARD JOURNEY NO PASSENGERS ARE PICKED -UP AFTER LEAVING KHAYELITSHA AND ON THE RETURN JOURNEY NO PASSENGERS ARE DROPPED-OFF BEFORE REACHING KHAYELITSHA. M51 KHAYELITSHA - MATATIELE -------FROM TAXI RANK AT THE TREK GARAGE IN LANSDOWNE ROAD KHAYELITSHA, LEFT TNTO MEW-WAY, LEFT ONTO R300, ONTO N1 ALONG N1 TO BEAUFORT WEST, INTO DONKIN STREET, RIGHT INTO VOORTREKKER STREET, INTO R61 TO ABERDEEN, LEFT ONTO R57 TO GRAAF REINET, LEFT ONTO N10 TO MIDDELBURG, LEFT ONTO R58 TO STEYNSBURG, MOLTENO, DORDRECHT, ELLIOT, INDWE, MACLAER, MOUNT FLETCHER STRAIGHT TO MATATIELE AND RETURN THE SAME ROUTE. E20 KHAYELITSHA - TSOLO _____ FROM TAXI RANK AT THE TREK GARAGE KHAYELITSHA, INTO LANSDOWNE ROAD, LEFT INTO MEW WAY, LEFT ONTO N2, ALONG N2, LEFT ONTO R300 TOWARDS N1, ONTO N1, ALONG N1 TO RICHMOND, RIGHT ONTO R398, ALONG R398 TO MIDDELBURG, ONTO R56, ALONG R56 TO INDWE, RIGHT ONTO R396, ALONG R396 TO TAXI RANK AT TSOLO AND RETURN ALONG THE SAME ROUTE. F61 KHAYELITSHA - TELLE BRIDGE FROM TAXI RANK AT TREK GARAGE IN LANSDOWNE ROAD KHAYELITSHA, LEFT INTO MEW WAY, LEFT ONTO N2, ALONG N2 TO R300, ONTO R300 TO N1, ONTO N1 TO COLESBERG, RIGHT ONTO R58 TO LADY GREY, RIGHT ONTO R393 TO STERKSPRUIT ONTO PALMIET ΑT TELLE BRIDGE AND RETURN ALONG THE SAME ROUTE. KHAYELITSHA - EAST LONDON _____ FROM KHAYELITSHA, LEFT ONTO R300, ONTO N1, ALONG N1, TO BEAUFORT WEST, RIGHT INTO R61 TOWARDS GRAAF REINET, PEASTON, THROUGH JANSENVILLE, SOMERSET, BISHO, MDANTSANE, EAST LONDON AND RETURN THE SAME ROUTE. KHAYELITSHA - JOHNANNESBURG -------FROM KHAYELITSHA INTO MEW WAY, RIGHT INTO N2 LEFT TO R300 ONTO N1 ALONG Ν1 TO LAINGSBURG, BEAUFORT WEST STRAIGHT INTO N1, THREE SISTER, TURN LEFT N12 VICTORIA WEST BRITSTOWN, HOPE TOWN, BLOEMHOF, KIMBERLEY, WARRENTON, HOPSTAD, VENTERSDORP, POTCHEFSTROOM, JOHANNESBURG AND RETURN. OP.8246280. (2) HANJANA JOSEPH BONGANI JB ID NO 6408086009080. (3)

DISTRICT: WYNBERG. POSTAL ADDRESS: 55790 MVUNDLA STR, KUYASA, KHAYELISHA, 7784 C/O CODETA - KHAYELITSHA CODETA KUWAIT RANK; SOLOMON, TSHUKU AVE;

TRUST FUND OFFICE, SITE C; KHAYELITSHA, 7784. (4) ADDITIONAL AUTHORITY, PERMIT NO. 1748359/1 FROM HANJANA JOSEPH BONGANI JB (15 X PASSENGERS, DISTRICT: WYNBERG). (5) 1 X 15 PASSENGERS. (6) THE CONVEYANCE OF TAXI PASSENGERS. (7) AUTHORITY: Permit No. 1748359/1 473 KHAYELITSHA - SEA POINT _____ FROM TAXI RANK AT THE SITE C KHAYELITSHA, LEFT INTO LANSDOWNE ROAD TOWARDS MEW WAY, LEFT AT TRAFFIC SIGNAL AT MEW WAY, LEFT ONTO N2, PROCEED ALONG N2 WHICH BECOMES SETTLERS WAY, ALONG SETTLERS WAY, EASTERN BOULEVARD, INTO TABLE BAY BOULEVARD, RIGHT INTO WESTERN BOULEVARD, ALONG WESTERN BOULEVARD, LEFT INTO ASHSTEAD ROAD, RIGHT INTO MAIN ROAD TO REGENT STREET, RIGHT TNTO QUEENS ROAD SEA POINT AND RETURN. AS FOLLOWS: INTO REGENT STREET, INTO MAIN ROAD, ALONG MAIN ROAD WHICH BECOMES SOMERSET ROAD, LEFT INTO BUITENRACHT STREET, RIGHT INTO HANS STRIJDOM AVE, LEFT INTO HEERENGRACHT, RIGHT INTO HERTZOG BOULEVARD, RIGHT INTO OSWALD PIROW STREET, RIGHT INTO EASTERN BOULEVARD, SETTLERS WAY, N2, MEW WAY, LANSDOWNE ROAD TO SITE C, KHAYELITSHA, SUBJECT TO THE CONDITION THAT PASSENGERS ARE NOT PICKED UP IN THE SEA POINT AND SUBJECT FURTHER TO THE CONDITION THAT PASSENGERS ARE ONLY PICKED UP AT TOP DECK CAPE TOWN RAILWAY STATION ON THE RETURN JOURNEY. 607 KHAYELITSHA - CAPE TOWN _____ FROM TAXI RANK AT SITE C KHAYELITSHA, RIGHT INTO HOZA STREET, LEFT INTO LANSDOWNE ROAD TOWARDS MEW WAY, LEFT AT TRAFFIC SIGNAL AT MEW WAY, LEFT ONTO N2, PROCEED ALONG N2 WHICH BECOMES SETTLERS WAY, ALONG SETTLERS WAY, INTO EASTERN BOULEVARD, LEFT INTO OSWALD PIROW STREET, RIGHT INTO TOP DECK CAPE TOWN RAILWAY STATION CAPE TOWN AND RETURN ALONG THE SAME ROUTE. D27 KHAYELITSHA - SEA POINT FROM TAXI RANK AT SITE C KHAYELITSHA, LEFT INTO LANSDOWNE ROAD, LEFT INTO MEW WAY, LEFT ONTO N2 WHICH BECOMES SETTLERS WAY, ALONG SETTLERS WAY, TNTO EASTERN BOULEVARD INTO TABLE BAY BOULEVARD INTO BUITENGRACHT STREET, RIGHT INTO SOMERSET ROAD, ALONG MAIN ROAD, INTO REGENT STREET SEA POINT AND RETURN AS FOLLOWS: INTO REGENT STREET, INTO MAIN ROAD, INTO SOMERSET ROAD, LEFT INTO BUITENGRACHT STREET, RIGHT INTO HERTZOG BOULEVARD, RIGHT INTO OSWALD PIROW STREET, RIGHT INTO EASTERN BOULEVARD, INTO SETTLERS WAY, MEW WAY, INTO LANSDOWNE ROAD TO TAXI RANK AT SITE C, KHAYELITSHA SUBJECT TO THE FOLLOWING CONDITIONS: (1) THAT PASSENGERS ARE NOT PICKED UP IN SEA POINT, (2) SUBJECT TO THE CONDITION THAT PASSENGERS ARE ONLY PICKED UP AT TOP DECK CAPE TOWN CONDITION THAT NO PASSENGERS ARE SET DOWN OR PICKED-UP ON WESTERN BOULEVARD AND RETURN THE SAME ROUTE. E79 KUWAIT - HARARE FROM SITE C KUWAIT RANK LEFT INTO SOLOMON TSHUKU LEFT INTO MAPHONGWANA AVENUE RIGHT INTO LANSDOWNE ROAD VIA LUZUKO AND DRIFTSAND OLD FAURE ROAD

BACK INTO LANSDOWNE ROAD RIGHT INTO SPINE ROAD LEFT INTO NTLAZANE ROAD RIGHT INTO STEVE BIKO ROAD LEFT INTO BUKWAYO ROAD RIGHT INTO NCUMO ROAD RIGHT INTO FUNZA STREET VIA KUYASA INTO WALTER SISULU ROAD VIA MAKAYA OSCAR MPETHA INTO TAMBO ROAD INTO BATANDWA NDONDO ROAD TO HARARE AND RETURN VIA THE SAME ROUTE. E80 KUWAIT - MAKHAYA _____ FROM SITE C KUWAIT RANK LEFT INTO SOLOMON TSHUKU LEFT INTO MAPHONGWANA AVENUE RIGHT INTO LANSDOWNE ROAD VIA LUZUKO AND DRIFTSAND OLD FAURE ROAD BACK INTO LANSDOWNE ROAD RIGHT INTO MEW WAY LEFT INTO PAMA ROAD RIGHT INTO KUSASA ROAD RIGHT INTO MAKABENI ROAD LEFT INTO SPINE ROAD TO LWANDLE DRIVE INTO ALBERTINA SISULU INTO MONGEZI ROAD INTO LAWULO RIGHT INTO LANSDOWNE INTO TUTU AVENUE RIGHT INTO LANSDOWNE ROAD LEFT INTO LINDELA ROAD TO MAKAZA AND RETURN VIA THE SAME ROUTE. E81 KUWAIT - MACASSAR _____ FROM SITE C KUWAIT RANK RIGHT INTO SOLOMON TSHUKU LEFT INTO LANSDOWNE ROAD RIGHT INTO MEW WAY LEFT INTO PAMA ROAD LEFT INTO BONGA DRIVE (M45) INTO SULANI DRIVE INTO NYATHI AVENUE INTO LANSDOWNE ROAD RIGHT INTO FUKUTHA ROAD INTO CEKETHA ROAD TO MACASSAR AND RETURN VIA THE SAME ROUTE. ADDITIONAL AUTHORITY _____ L80-KHAYELITSHA - WILLOWVALE _____ FROM TAXI RANK AT THE TREK GARAGE IN LANSDOWNE ROAD KHAYELITSHA, LEFT TNTO MEW WAY, LEFT ONTO R300, ONTO N1 ALONG N1 TO BEAUFORT WEST, INTO DONKIN STREET, RIGHT INTO VOORTREKKER STREET, INTO R61, ALONG R61 TO ABERDEEN, LEFT ONTO R57 TO GRAAFF REINET, THEN ALONG THE R61 TO QUEENSTOWN, COFIMVABA, TSOMO, NGQAMAKHWE, BUTTERWORTH, IDUTYWA STRAIGHT TO WILLOWVALE AND RETURN. 537 KHAYELITSHA - EAST LONDON ------FROM THE TREK GARAGE IN LANSDOWNE ROAD KHAYELITSHA, LEFT INTO MEW WAY, LEFT ONTO N2, LEFT ONTO R300, ONTO N1, ALONG N1 UNTIL BEAUFORT WEST, RIGHT TNTO R61, ALONG R61 TOWARDS GRAAFF REINETTE, TURN RIGHT TO PORT ELIZABETH, THROUGH JANSENVILLE, SOMERSET EAST, ADELAIDE, FORT BEAUFORT, MADALA, ALICE, KING WILLIAMS TOWN TO EAST LONDON AND RETURN ALONG THE SAME ROUTE. C38-KHAYELITSHA - QUEENSTOWN _____ FROM THE TAXI RANK AT THE TREK GARAGE IN LANSDOWNE ROAD KHAYELITSHA, LEFT INTO MEW WAY, LEFT ONTO R300, ONTO N1, ALONG N1 TO BEAUFORT WEST, INTO DONKIN STREET, RIGHT INTO VOORTREKKER STREET, INTO R61, ALONG R61 TO ABERDEEN, LEFT ONTO R57 TO GRAAFF REINET, THEN ALONG THE R61 TO OUEENSTOWN. RIGHT INTO ROBERTSON ROAD, RIGHT INTO CALDERWOOD STREET TO TAXI RANK IN CALDERWOOD STREET QUEENSTOWN AND RETURN ALONG THE SAME ROUTE. F55-KHAYELITSHA - KING WILLIAMSTOWN _____

FROM TAXI RANK AT THE TREK GARAGE IN KHAYELITSHA, INTO LANSDOWNE ROAD, LEFT INTO MEW WAY, RIGHT ONTO N2, ALONG N2 TO KING WILLIAMSTOWN AND RETURN ALONG THE SAME ROUTE. L79-KHAYELITSHA - LADY FRERE ------FROM TAXI RANK AT THE TREK GARAGE IN LANSDOWNE ROAD KHAYELITSHA, LEFT TNTO MEW WAY, LEFT ONTO R300, ONTO N1 ALONG N1 TO BEAUFORT WEST INTO DONKIN STREET, RIGHT INTO VOORTREKKER STREET, INTO R61, ALONG R61 TO ABERDEEN, LEFT ONTO R57 TO GRAAF REINET, THEN ALONG THE R61 TO QUEENSTOWN, STRAIGHT TO LADY FRERE AND RETURN THE SAME ROUTE. E9-KHAYELITSHA - EAST LONDON FROM TAXI RANK AT THE TREK GARAGE IN KHAYELITSHA, INTO LANSDOWNE ROAD, LEFT INTO MEW WAY, RIGHT ONTO N2, ALONG N2 TO KING WILLIAMSTOWN, ALONG N2 TO THE AMALINDA OFF-RAMP IN EAST LONDON, PROCEED ALONG THE OFF-RAMP TO THE STOP STREET, TURN RIGHT INTO VOORTREKKER ROAD AND PROCEED ALONG VOORTREKKER ROAD WHICH BECOMES AMALINDA MAIN ROAD TO THE FRERE HOSPITAL, TURN RIGHT INTO LENNOX ROAD AND PROCEED TO THE 4 WAY STOP AT THE ORIENTAL PLAZA, PROCEED ALONG MILNER ROAD TO THE STOP STREET, TURN RIGHT INTO ST. JOHN'S ROAD TO THE ROBOT, THEN TURN LEFT INTO NORT WEST EXPRESS WAY, PROCEED ALONG NORTH WEST EXPRESS WAY WHICH BECOMES BUFFALO STREET, TURN INTO EAST LONDON TAXI CITY RANK AND RETURN. E98-KHAYELITSHA - UMTATA ------FROM THE TAXI RANK AT THE TREK GARAGE IN LANSDOWNE ROAD KHAYELITSHA, LEFT INTO MEW WAY, LEFT ONTO R300, ONTO N1, ALONG N1 TO BEAUFORT WEST, INTO DONKIN STREET, RIGHT INTO VOORTREKKER STREET, INTO R61, ALONG R61 TO ABERDEEN, LEFT ONTO R57 TO GRAAFF REINET, THEN ALONG THE R61 TO QUEENSTOWN, RIGHT INTO ROBERTSON ROAD, RIGHT INTO CALDERWOOD STREET TO TAXI RANK IN CALDERWOOD STREET QUEENSTOWN, INTO R61 TO TAXI RANK IN UMTATA AND RETURN ALONG THE SAME ROUTE. 060-KHAYELITSHA - MDANTSANE _____ FROM KHAYELITSHA LEFT INTO MEW WAY, LEFT ONTO R300, RIGHT ONTO N1 ALONG Ν1 TO BEAUFORT WEST RIGHT ONTO R61 TO ABERDEEN, RIGHT ONTO R63 TO KEISKAMMAHOEK, PROCEED ALONG R352 TO TANDALA, LEFT ONTO N2 TO KING WILLIAMS TOWN, RIGHT INTO WELLINGTON STREET TO TAXI RANK IN KING WILLIAMS TOWN, MDANTSANE AND RETURN THE SAME ROUTE. 061-KHAYELITSHA - MDANTSANE ------FROM KHAYELITSHA LEFT INTO MEW WAY, RIGHT ONTO N2, PAST SOMERSET WEST, GRABOUW, CALEDON, SWELLENDAM, RIVERSDALE, GEORGE, KNYSNA, HUMANSDORP, PORT ELIZABETH, GRAHAMSTOWN TO FISH RIVER NEAR PEDDIE AND RAY TO KING WILLIAMS TOWN MDANTSANE AND RETURN THE SAME ROUTE. E97-KHAYELITSHA - MDANTSANE _____ FROM TAXI RANK AT THE TREK GARAGE IN KHAYELITSHA, INTO LANSDOWNE ROAD, LEFT

No. 35418 93

INTO MEW WAY, RIGHT ONTO N2, ALONG N2 TO PORT ELIZABETH, INTO R72, ALONG R72 TO TAXI RANK IN MDANTSANE AND RETURN ALONG THE SAME ROUTE SUBJECT TO THE CONDITION THAT ON THE FORWARD JOURNEY NO PASSENGERS ARE PICKED -UP AFTER LEAVING KHAYELITSHA AND ON THE RETURN JOURNEY NO PASSENGERS ARE DROPPED-OFF BEFORE REACHING KHAYELITSHA. M51-KHAYELITSHA - MATATIELE _____ FROM TAXI RANK AT THE TREK GARAGE IN LANSDOWNE ROAD KHAYELITSHA, LEFT TNTO MEW-WAY, LEFT ONTO R300, ONTO N1 ALONG N1 TO BEAUFORT WEST, INTO DONKIN STREET, RIGHT INTO VOORTREKKER STREET, INTO R61 TO ABERDEEN, LEFT ONTO R57 TO GRAAF REINET, LEFT ONTO N10 TO MIDDELBURG, LEFT ONTO R58 TO STEYNSBURG, MOLTENO, DORDRECHT, ELLIOT, INDWE, MACLAER, MOUNT FLETCHER STRAIGHT TO MATATIELE AND RETURN THE SAME ROUTE. E20-KHAYELITSHA - TSOLO _____ FROM TAXI RANK AT THE TREK GARAGE KHAYELITSHA, INTO LANSDOWNE ROAD, LEFT INTO MEW WAY, LEFT ONTO N2, ALONG N2, LEFT ONTO R300 TOWARDS N1, ONTO N1, ALONG N1 TO RICHMOND, RIGHT ONTO R398, ALONG R398 TO MIDDELBURG, ONTO R56, ALONG R56 TO INDWE, RIGHT ONTO R396, ALONG R396 TO TAXI RANK AT TSOLO AND RETURN ALONG THE SAME ROUTE. F61-KHAYELITSHA - TELLE BRIDGE FROM TAXI RANK AT TREK GARAGE IN LANSDOWNE ROAD KHAYELITSHA, LEFT INTO MEW WAY, LEFT ONTO N2, ALONG N2 TO R300, ONTO R300 TO N1, ONTO N1 TO COLESBERG, RIGHT ONTO R58 TO LADY GREY, RIGHT ONTO R393 TO STERKSPRUIT ONTO PALMIET AΤ TELLE BRIDGE AND RETURN ALONG THE SAME ROUTE. KHAYELITSHA - EAST LONDON _____ FROM KHAYELITSHA, LEFT ONTO R300, ONTO N1, ALONG N1, TO BEAUFORT WEST, RIGHT INTO R61 TOWARDS GRAAF REINET, PEASTON, THROUGH JANSENVILLE, SOMERSET, BISHO, MDANTSANE, EAST LONDON AND RETURN THE SAME ROUTE. KHAYELITSHA - JOHNANNESBURG _____ FROM KHAYELITSHA INTO MEW WAY, RIGHT INTO N2 LEFT TO R300 ONTO N1 ALONG Ν1 TO LAINGSBURG, BEAUFORT WEST STRAIGHT INTO N1, THREE SISTER, TURN LEFT N12 VICTORIA WEST BRITSTOWN, HOPE TOWN, BLOEMHOF, KIMBERLEY, WARRENTON, HOPSTAD, VENTERSDORP, POTCHEFSTROOM, JOHANNESBURG AND RETURN. OP.8246281. (2) RUM SINDISO DIFFERENCE SD ID NO 4809245221080. (3) DISTRICT: WYNBERG. POSTAL ADDRESS: 39 SINQOLAMTHI STREET, ILITHA PARK, KHAYELITSHA, 7785 C/O CODETA - KHAYELITSHA CODETA KUWAIT RANK; SOLOMON, TSHUKU AVE; TRUST FUND OFFICE, SITE C; KHAYELITSHA, 7784. (4) ADDITIONAL AUTHORITY, PERMIT NO. 501273/8 FROM RUM SINDISO DIFFERENCE SD (15 X PASSENGERS, DISTRICT: WYNBERG). (5) 1 X 15 PASSENGERS. (6) THE CONVEYANCE OF OTHER. (7) AUTHORITY: Permit No. 501273/8 473 KHAYELITSHA - SEA POINT _____ FROM TAXI RANK AT SITE C KHAYELITSHA, LEFT INTO LANSDOWNE

ROAD TOWARDS MEW WAY, LEFT AT TRAFFIC SIGNAL AT MEW WAY, LEFT ONTO N2, PROCEED ALONG N2 WHICH BECOMES SETTLERS WAY, ALONG SETTLERS WAY, EASTERN BOULEVARD, INTO TABLE BAY BOULEVARD, RIGHT INTO WESTERN BOULEVARD, ALONG WESTERN BOULEVARD, LEFT INTO ASHSTEAD ROAD, RIGHT INTO MAIN ROAD TO REGENT STREET, RIGHT INTO QUEENS ROAD, SEA POINT AND RETURN AS FOLLOWS:

INTO REGENT STREET, INTO MAIN ROAD, ALONG MAIN ROAD WHICH BECOMES SOMERSET ROAD, LEFT INTO BUITENGRACHT STREET, RIGHT INTO HANS STRIJDOM AVE, LEFT INTO HEERENGRACHT, RIGHT INTO HERTZOG BOULEVARD, RIGHT INTO OSWALD PIROW STREET, RIGHT INTO TOP DECK, CAPE TOWN RAILWAY STATION, LEFT INTO OSWALD PIROW STREET, RIGHT INTO EASTERN BOULEVARD, SETTLERS WAY, N2, MEW WAY, LANSDOWNE ROAD TO SITE C, KHAYELITSHA SUBJECT TO THE FOLLOWING CONDITIONS:- 1) THAT PASSENGERS ARE NOT PICKED UP IN SEA POINT; 2) SUBJECT TO THE CONDITION THAT PASSENGERS ARE ONLY PICKED UP AT TOP DECK, CAPE TOWN RAILWAY STATION ON THE RETURN JOURNEY AND 3) SUBJECT TO THE CONDITION THAT NO PASSENGERS ARE SET DOWN OR PICKED-UP ON WESTERN BOULEVARD.

D27 KHAYELITSHA - SEA POINT

FROM TAXI RANK AT SITE C, KHAYELITSHA, LEFT INTO LANSDOWNE ROAD, LEFT INTO MEW WAY, LEFT ONTO N2, PROCEED ALONG N2 WHICH BECOMES SETTLERS WAY, ALONG SETTLERS WAY, INTO EASTERN BOULEVARD, INTO TABLE BAY BOULEVARD, INTO BUITENGRACHT STREET, RIGHT INTO SOMERSET ROAD, ALONG MAIN ROAD, INTO REGENT STREET, SEA POINT AND RETURN AS FOLLOWS: INTO REGENT STREET, INTO MAIN ROAD, INTO SOMERSET ROAD, LEFT INTO BUITENGRACHT STREET, RIGHT INTO HANS STRIJDOM AVE, LEFT INTO HEERENGRACHT ROAD, RIGHT INTO HERTZOG BOULEVARD, RIGHT INTO OSWALD PIROW STREET, RIGHT INTO TOP DECK, CAPE TOWN RAILWAY STATION, CAPE TOWN, LEFT INTO OSWALD PIROW STREET, RIGHT INTO EASTERN BOULEVARD, INTO SETTLERS WAY, INTO MEW WAY, INTO LANSDOWNE ROAD TO TAXI RANK AT SITE C, KHAYELITSHA SUBJECT TO THE FOLLOWING CONDITIONS: 1) THAT PASSENGERS ARE NOT PICKED UP IN SEA POINT; 2) SUBJECT TO THE CONDITION THAT PASSENGERS ARE ONLY PICKED UP AT TOP DECK, CAPE TOWN RAILWAY STATION ON THE RETURN JOURNEY AND 3) SUBJECT TO THE CONDITION THAT NO PASSENGERS ARE SET DOWN OR PICKED UP ON WESTERN BOULEVARD.

607 KHAYELITSHA - CAPE TOWN

FROM TAXI RANK AT SITE C, KHAYELITSHA RIGHT INTO HOZA STREET, LEFT INTO LANSDOWNE ROAD TOWARDS MEW WAY, LEFT AT TRAFFIC SIGNAL AT MEW WAY, LEFT ONTO N2, PROCEED ALONG N2 WHICH BECOMES SETTLERS WAY, ALONG SETTLERS WAY, INTO EASTERN BOULEVARD, LEFT INTO OSWALD PIROW STREET, RIGHT INTO TOP DECK, CAPE TOWN RAILWAY STATION CAPE TOWN AND RETURN ALONG THE SAME ROUTE SUBJECT TO THE CONDITION THAT ON THE FORWARD JOURNEY NO PASSENGERS ARE PICKED-UP OR SET DOWN AFTER THE VEHICLE HAS LEFT KHAYELITSHA AND ONLY DROPPED-OFF AT TOP DECK CAPE TOWN RAILWAY STATION AND ON THE RETURN JOURNEY NO PASSENGERS BE PICKED-UP AFTER LEAVING TOP DECK CAPE TOWN RAILWAY STATION AND ONLY DROPPED-OFF AFTER REACHING KHAYELITSHA. E08 KHAYELITSHA – EAST LONDON

FROM TAXI RANK AT THE TREK GARAGE IN KHAYELITSHA, INTO LANSDOWNE ROAD, LEFT INTO MEW WAY, RIGHT ONTO N2, ALONG TO PORT ELIZABETH, INTO R72, ALONG R72 TO TAXI RANK IN EAST LONDON AND RETURN ALONG THE SAME ROUTE. C38 KHAYELITSHA - UMTATA _____ FROM THE TAXI RANK AT THE TREK GARAGE IN LANSDOWNE ROAD KHAYELITSHA, LEFT INTO MEW WAY, LEFT ONTO R300, ONTO N1, ALONG N1 TO BEAUFORT WEST, INTO DONKIN STREET, RIGHT INTO VOORTREKKER STREET, INTO R61 TO ABERDEEN, LEFT ONTO R57 TO GRAAFF REINET, THEN ALONG THE R61, ALONG R61 TO ABERDEEN, LEFT ONTO R57 TO GRAAFF REINET, THEN ALONG THE R61 TO QUEENSTOWN, RIGHT INTO ROBERTSON ROAD, RIGHT INTO CALDERWOOD STREET TO TAXI RANK IN CALDERWOOD STREET UMTATA AND RETURN ALONG THE SAME ROUTE. E20 KHAYELITSHA - TSOLO _____ FROM TAXI RANK AT THE TREK GARAGE KHAYELITSHA, INTO LANSDOWNE ROAD, LEFT INTO MEW WAY, LEFT ONTO N2, ALONG, LEFT ONTO R300 TOWARDS N1, ALONG N1 TO RICHMOND, RIGHT ONTO R398, ALONG R398 TO MIDDELBURG, ONTO R56, ALONG R56 TΟ INDWE, RIGHT ONTO R396, ALONG R396 TO TAXI RANK TSOLO AND RETURN ALONG THE SAME ROUTE. F44 KHAYELITSHA - IDUTYWA _____ FROM TAXI RANK AT TREK GARAGE IN LANSDOWNE ROAD KHAYELITSHA LEFT INTO MEW WAY, LEFT ONTO N2, ALONG N2 TO R300, ONTO N1, ONTO N1 TO WORCESTER, RIGHT ONTO R60 THROUGH ROBERTSON AND ASHTON, RIGHT TO SWELLENDAM, LEFT ONTO N2, ALONG N2 TO COLCHESTER, RIGHT INTO R72 TO EAST LONDON, ONTO N2 TO IDUTYWA AND RETURN ALONG THE SAME ROUTE. F61 KHAYELITSHA - TELLE BRIDGE _____ FROM TAXI RANK AT TREK GARAGE IN LANSDOWNE ROAD KHAYELITSHA LEFT INTO MEW WAY, LEFT ONTO N2, TO R300, ONTO N1 TO COLESBURG, RIGHT ONTO R58 TO LADY GREY, RIGHT ONTO R393 TO STERKSPRUIT ONTO PALMIET AT TELLE BRIDGE AND RETURN ALONG THE SAME ROUTE. E99 KHAYELITSHA - MDANTSANE _____ FROM TAXI RANK SITE C IN KHAYELITSHA LEFT INTO MEW WAY, LEFT ONTO N2, LEFT ONTO R300, ONTO N1, ALONG N1 TO BEAUFORT WEST, RIGHT INTO R61 ALONG R61 TOWARDS GRAAFF REINET, TURN RIGHT TO PORT ELIZABETH, THROUGH JANSENVILLE, SOMERSET EAST, ADELAIDE, FORT BEAUFORT, MADALA, ALICE, KING WILLIAM'S TOWN TO MDANTSANE AND RETURN ALONG THE SAME ROUTE. 537 KHAYELITSHA - EAST LONDON -------FROM THE TAXI GARAGE IN LANSDOWNE ROAD, KHAYELITSHA, LEFT INTO MEW WAY, LEFT ONTO R300, ONTO N1, ALONG N1, UNTIL BEAUFORT WEST, RIGHT INTO R61, ALONG R61 TOWARDS GRAAFF REINET, TURN RIGHT TO PORT ELIZABETH, THROUGH JANSENVILLE, SOMERSET EAST, ADELAIDE, FORT BEAUFORT, MADALE, ALICE, KING WILLIAM'S TOWN TO EAST LONDON AND RETURN ALONG THE SAME ROUTE. ADDITIONAL AUTHORITY ------L80 KHAYELITSHA - WILLOWVALE FROM TAXI RANK AT THE TREK GARAGE IN LANSDOWNE ROAD KHAYELITSHA, LEFT INTO

MEW WAY, LEFT ONTO R300, ONTO N1 ALONG N1 TO BEAUFORT WEST, INTO DONKIN STREET, RIGHT INTO VOORTREKKER STREET, INTO R61, ALONG R61 TO ABERDEEN, LEFT ONTO R57 TO GRAAFF REINET, THEN ALONG THE R61 TO QUEENSTOWN, COFIMVABA, TSOMO, NGQAMAKHWE, BUTTERWORTH, IDUTYWA STRAIGHT TO WILLOWVALE AND RETURN. 537 KHAYELITSHA - EAST LONDON _____ FROM THE TREK GARAGE IN LANSDOWNE ROAD KHAYELITSHA, LEFT INTO MEW WAY, LEFT ONTO N2, LEFT ONTO R300, ONTO N1, ALONG N1 UNTIL BEAUFORT WEST, RIGHT INTO R61, ALONG R61 TOWARDS GRAAFF REINETTE, TURN RIGHT TO PORT ELIZABETH, THROUGH JANSENVILLE, SOMERSET EAST, ADELAIDE, FORT BEAUFORT, MADALA, ALICE, KING WILLIAMS TOWN TO EAST LONDON AND RETURN ALONG THE SAME ROUTE. C38 KHAYELITSHA - QUEENSTOWN _____ FROM THE TAXI RANK AT THE TREK GARAGE IN LANSDOWNE ROAD KHAYELITSHA, LEFT INTO MEW WAY, LEFT ONTO R300, ONTO N1, ALONG N1 TO BEAUFORT WEST, INTO DONKIN STREET, RIGHT INTO VOORTREKKER STREET, INTO R61, ALONG R61 TO ABERDEEN, LEFT ONTO R57 TO GRAAFF REINET, THEN ALONG THE R61 TO QUEENSTOWN, RIGHT INTO ROBERTSON ROAD, RIGHT INTO CALDERWOOD STREET TO TAXI RANK IN CALDERWOOD STREET QUEENSTOWN AND RETURN ALONG THE SAME ROUTE. F55 KHAYELITSHA - KING WILLIAMSTOWN ------FROM TAXI RANK AT THE TREK GARAGE IN KHAYELITSHA, INTO LANSDOWNE ROAD, LEFT INTO MEW WAY, RIGHT ONTO N2, ALONG N2 TO KING WILLIAMSTOWN AND RETURN ALONG THE SAME ROUTE. L79 KHAYELITSHA - LADY FRERE FROM TAXI RANK AT THE TREK GARAGE IN LANSDOWNE ROAD KHAYELITSHA, LEFT INTO MEW WAY, LEFT ONTO R300, ONTO N1 ALONG N1 TO BEAUFORT WEST INTO DONKIN STREET, RIGHT INTO VOORTREKKER STREET, INTO R61, ALONG R61 TO ABERDEEN, LEFT ONTO R57 TO GRAAF REINET, THEN ALONG THE R61 TO QUEENSTOWN, STRAIGHT TO LADY FRERE AND RETURN THE SAME ROUTE. E9 KHAYELITSHA - EAST LONDON _____ FROM TAXI RANK AT THE TREK GARAGE IN KHAYELITSHA, INTO LANSDOWNE ROAD, LEFT INTO MEW WAY, RIGHT ONTO N2, ALONG N2 TO KING WILLIAMSTOWN, ALONG N2 TO THE AMALINDA OFF-RAMP IN EAST LONDON, PROCEED ALONG THE OFF-RAMP TO THE STOP STREET, TURN RIGHT INTO VOORTREKKER ROAD AND PROCEED ALONG VOORTREKKER ROAD WHICH BECOMES AMALINDA MAIN ROAD TO THE FRERE HOSPITAL, TURN RIGHT INTO LENNOX ROAD AND PROCEED TO THE 4 WAY STOP AT THE ORIENTAL PLAZA, PROCEED ALONG MILNER ROAD TO THE STOP STREET, TURN RIGHT INTO ST. JOHN'S ROAD TO THE ROBOT, THEN TURN LEFT INTO NORTH WEST EXPRESS WAY, PROCEED ALONG NORTH WEST EXPRESS WAY WHICH BECOMES BUFFALO STREET, TURN INTO EAST LONDON TAXI CITY RANK AND RETURN. E98 KHAYELITSHA - UMTATA

No. 35418 97

FROM THE TAXI RANK AT THE TREK GARAGE IN LANSDOWNE ROAD KHAYELITSHA, LEFT INTO MEW WAY, LEFT ONTO R300, ONTO N1, ALONG N1 TO BEAUFORT WEST, INTO DONKIN STREET, RIGHT INTO VOORTREKKER STREET, INTO R61, ALONG R61 TO ABERDEEN, LEFT ONTO R57 TO GRAAFF REINET, THEN ALONG THE R61 TO QUEENSTOWN, RIGHT INTO ROBERTSON ROAD, RIGHT INTO CALDERWOOD STREET TO TAXI RANK IN CALDERWOOD STREET QUEENSTOWN, INTO R61 TO TAXI RANK IN UMTATA AND RETURN ALONG THE SAME ROUTE. 060 KHAYELITSHA - MDANTSANE ------FROM KHAYELITSHA LEFT INTO MEW WAY, LEFT ONTO R300, RIGHT ONTO N1 ALONG N1 TO BEAUFORT WEST RIGHT ONTO R61 TO ABERDEEN, RIGHT ONTO R63 TO KEISKAMMAHOEK, PROCEED ALONG R352 TO TANDALA, LEFT ONTO N2 TO KING WILLIAMS TOWN, RIGHT INTO WELLINGTON STREET TO TAXI RANK IN KING WILLIAMS TOWN, MDANTSANE AND RETURN THE SAME ROUTE. 061 KHAYELITSHA - MDANTSANE _____ FROM KHAYELITSHA LEFT INTO MEW WAY, RIGHT ONTO N2, PAST SOMERSET WEST, GRABOUW, CALEDON, SWELLENDAM, RIVERSDALE, GEORGE, KNYSNA, HUMANSDORP, PORT ELIZABETH, GRAHAMSTOWN TO FISH RIVER NEAR PEDDIE AND RAY TO KING WILLIAMS TOWN MDANTSANE AND RETURN THE SAME ROUTE. E97 KHAYELITSHA - MDANTSANE _____ FROM TAXI RANK AT THE TREK GARAGE IN KHAYELITSHA, INTO LANSDOWNE ROAD, LEFT INTO MEW WAY, RIGHT ONTO N2, ALONG N2 TO PORT ELIZABETH, INTO R72, ALONG R72 TO TAXI RANK IN MDANTSANE AND RETURN ALONG THE SAME ROUTE SUBJECT TO THE CONDITION THAT ON THE FORWARD JOURNEY NO PASSENGERS ARE PICKED -UP AFTER LEAVING KHAYELITSHA AND ON THE RETURN JOURNEY NO PASSENGERS ARE DROPPED-OFF BEFORE REACHING KHAYELITSHA. M51 KHAYELITSHA - MATATIELE _____ FROM TAXI RANK AT THE TREK GARAGE IN LANSDOWNE ROAD KHAYELITSHA, LEFT INTO MEW-WAY, LEFT ONTO R300, ONTO N1 ALONG N1 TO BEAUFORT WEST, INTO DONKIN STREET, RIGHT INTO VOORTREKKER STREET, INTO R61 TO ABERDEEN, LEFT ONTO R57 TO GRAAF REINET, LEFT ONTO N10 TO MIDDELBURG, LEFT ONTO R58 TO STEYNSBURG, MOLTENO, DORDRECHT, ELLIOT, INDWE, MACLAER, MOUNT FLETCHER STRAIGHT TO MATATIELE AND RETURN THE SAME ROUTE. E20 KHAYELITSHA - TSOLO _____ FROM TAXI RANK AT THE TREK GARAGE KHAYELITSHA, INTO LANSDOWNE ROAD, LEFT INTO MEW WAY, LEFT ONTO N2, ALONG N2, LEFT ONTO R300 TOWARDS N1, ONTO N1, ALONG N1 TO RICHMOND, RIGHT ONTO R398, ALONG R398 TO MIDDELBURG, ONTO R56, ALONG R56 TO INDWE, RIGHT ONTO R396, ALONG R396 TO TAXI RANK AT TSOLO AND RETURN ALONG THE SAME ROUTE. F61 KHAYELITSHA - TELLE BRIDGE -------FROM TAXI RANK AT TREK GARAGE IN LANSDOWNE ROAD KHAYELITSHA, LEFT INTO MEW WAY, LEFT ONTO N2, ALONG N2 TO R300, ONTO R300 TO N1, ONTO N1 TO COLESBERG,

RIGHT ONTO R58 TO LADY GREY, RIGHT ONTO R393 TO STERKSPRUIT ONTO PALMIET AТ TELLE BRIDGE AND RETURN ALONG THE SAME ROUTE. KHAYELITSHA - EAST LONDON _____ FROM KHAYELITSHA, LEFT ONTO R300, ONTO N1, ALONG N1, TO BEAUFORT WEST, RIGHT INTO R61 TOWARDS GRAAF REINET, PEASTON, THROUGH JANSENVILLE, SOMERSET, BISHO, MDANTSANE, EAST LONDON AND RETURN THE SAME ROUTE. KHAYELITSHA - JOHNANNESBURG _____ FROM KHAYELITSHA INTO MEW WAY, RIGHT INTO N2 LEFT TO R300 ONTO N1 ALONG N1 TO LAINGSBURG, BEAUFORT WEST STRAIGHT INTO N1, THREE SISTER, TURN LEFT N12 VICTORIA WEST BRITSTOWN, HOPE TOWN, BLOEMHOF, KIMBERLEY, WARRENTON, HOPSTAD, VENTERSDORP, POTCHEFSTROOM, JOHANNESBURG AND RETURN. OP.8246282. (2) RUM SINDISO DIFFERENCE SD ID NO 4809245221080. (3) DISTRICT: WYNBERG. POSTAL ADDRESS: 39 SINQOLAMTHI STREET, ILITHA PARK, KHAYELITSHA, 7785 C/O CODETA - KHAYELITSHA CODETA KUWAIT RANK; SOLOMON, TSHUKU AVE; TRUST FUND OFFICE, SITE C; KHAYELITSHA, 7784. (4) ADDITIONAL AUTHORITY, PERMIT NO. 1786956/0 FROM RUM SINDISO DIFFERENCE SD (13 X PASSENGERS, DISTRICT: WYNBERG). (5) 1 X 13 PASSENGERS. (6) THE CONVEYANCE OF TAXI PASSENGERS. (7) AUTHORITY: Permit No. 1786956/0 473 KHAYELITSHA - SEA POINT ------FROM TAXI RANK AT SITE C KHAYELITSHA, LEFT INTO LANSDOWNE ROAD TOWARDS MEW WAY, LEFT AT TRAFFIC SIGNAL AT MEW WAY, LEFT ONTO N2, PROCEED ALONG N2 WHICH BECOMES SETTLERS WAY, ALONG SETTLERS WAY, EASTERN BOULEVARD, INTO TABLE BAY BOULEVARD, RIGHT INTO WESTERN BOULEVARD, ALONG WESTERN BOULEVARD, LEFT INTO ASHSTEAD ROAD, RIGHT INTO MAIN ROAD TO REGENT STREET, RIGHT INTO QUEENS ROAD SEA POINT AND RETURN AS FOLLOWS: INTO REGENT STREET, INTO MAIN ROAD, ALONG MAIN ROAD WHICH BECOMES SOMERSET ROAD, LEFT INTO BUITENGRACHT STREET, RIGHT INTO HANS STRIJDOM AVE, LEFT INTO HEERENGRACHT, RIGHT INTO HERTZOG BOULEVARD, RIGHT INTO OSWALD PIROW STREET, RIGHT INTO TOP DECK CAPE TOWN RAILWAY STATION, LEFT INTO OSWALD PIROW STREET, RIGHT INTO EASTERN BOULEVARD, SETTLERS WAY, N2, MEW WAY, LANSDOWNE ROAD TO SITE C KHAYELITSHA.SUBJECT TO THE FOLLOWING CONDITION: 1) THAT PASSENGERS ARE NOT PICKED UP IN SEA POINT, 2) SUBJECT TO THE CONDITION THAT PASSENGERS ARE ONLY PICKED UP AT TOP DECK CAPE TOWN RAILWAY STATION ON THE RETURN JOURNEY AND 3) SUBJECT TO THE CONDITION THAT NOPASSENGERSARESETDOWN OR PICKED-UP ON WESTERN BOULEVARD. ADDITIONAL AUTHORITY _____ L80 KHAYELITSHA - WILLOWVALE FROM TAXI RANK AT THE TREK GARAGE IN LANSDOWNE ROAD KHAYELITSHA, LEFT INTO MEW WAY, LEFT ONTO R300, ONTO N1 ALONG N1 TO BEAUFORT WEST, INTO DONKIN

STREET, RIGHT INTO VOORTREKKER STREET, INTO R61, ALONG R61 TO ABERDEEN, LEFT ONTO R57 TO GRAAFF REINET, THEN ALONG THE R61 TO QUEENSTOWN, COFIMVABA, TSOMO, NGQAMAKHWE, BUTTERWORTH, IDUTYWA STRAIGHT TO WILLOWVALE AND RETURN. 537 KHAYELITSHA - EAST LONDON _____ FROM THE TREK GARAGE IN LANSDOWNE ROAD KHAYELITSHA, LEFT INTO MEW WAY, LEFT ONTO N2, LEFT ONTO R300, ONTO N1, ALONG N1 UNTIL BEAUFORT WEST, RIGHT INTO R61, ALONG R61 TOWARDS GRAAFF REINETTE, TURN RIGHT TO PORT ELIZABETH, THROUGH JANSENVILLE, SOMERSET EAST, ADELAIDE, FORT BEAUFORT, MADALA, ALICE, KING WILLIAMS TOWN TO EAST LONDON AND RETURN ALONG THE SAME ROUTE. C38 KHAYELITSHA - QUEENSTOWN FROM THE TAXI RANK AT THE TREK GARAGE IN LANSDOWNE ROAD KHAYELITSHA, LEFT INTO MEW WAY, LEFT ONTO R300, ONTO N1, ALONG N1 TO BEAUFORT WEST, INTO DONKIN STREET, RIGHT INTO VOORTREKKER STREET, INTO R61, ALONG R61 TO ABERDEEN, LEFT ONTO R57 TO GRAAFF REINET, THEN ALONG THE R61 TO QUEENSTOWN, RIGHT INTO ROBERTSON ROAD, RIGHT INTO CALDERWOOD STREET TO TAXI RANK IN CALDERWOOD STREET QUEENSTOWN AND RETURN ALONG THE SAME ROUTE. F55 KHAYELITSHA - KING WILLIAMSTOWN ------FROM TAXI RANK AT THE TREK GARAGE IN KHAYELITSHA, INTO LANSDOWNE ROAD, LEFT INTO MEW WAY, RIGHT ONTO N2, ALONG N2 TO KING WILLIAMSTOWN AND RETURN ALONG THE SAME ROUTE. L79 KHAYELITSHA - LADY FRERE FROM TAXI RANK AT THE TREK GARAGE IN LANSDOWNE ROAD KHAYELITSHA, LEFT INTO MEW WAY, LEFT ONTO R300, ONTO N1 ALONG N1 TO BEAUFORT WEST INTO DONKIN STREET, RIGHT INTO VOORTREKKER STREET, INTO R61, ALONG R61 TO ABERDEEN, LEFT ONTO R57 TO GRAAF REINET, THEN ALONG THE R61 TO QUEENSTOWN, STRAIGHT TO LADY FRERE AND RETURN THE SAME ROUTE. E9 KHAYELITSHA - EAST LONDON _____ FROM TAXI RANK AT THE TREK GARAGE IN KHAYELITSHA, INTO LANSDOWNE ROAD, LEFT INTO MEW WAY, RIGHT ONTO N2, ALONG N2 TO KING WILLIAMSTOWN, ALONG N2 TO THE AMALINDA OFF-RAMP IN EAST LONDON, PROCEED ALONG THE OFF-RAMP TO THE STOP STREET, TURN RIGHT INTO VOORTREKKER ROAD AND PROCEED ALONG VOORTREKKER ROAD WHICH BECOMES AMALINDA MAIN ROAD TO THE FRERE HOSPITAL, TURN RIGHT INTO LENNOX ROAD AND PROCEED TO THE 4 WAY STOP AT THE ORIENTAL PLAZA, PROCEED ALONG MILNER ROAD TO THE STOP STREET, TURN RIGHT INTO ST. JOHN'S ROAD TO THE ROBOT, THEN TURN LEFT INTO NORTH WEST EXPRESS WAY, PROCEED ALONG NORTH WEST EXPRESS WAY WHICH BECOMES BUFFALO STREET, TURN INTO EAST LONDON TAXI CITY RANK AND RETURN. E98 KHAYELITSHA - UMTATA _____ FROM THE TAXI RANK AT THE TREK GARAGE IN LANSDOWNE ROAD KHAYELITSHA, LEFT

INTO MEW WAY, LEFT ONTO R300, ONTO N1, ALONG N1 TO BEAUFORT WEST, INTO DONKIN STREET, RIGHT INTO VOORTREKKER STREET, INTO R61, ALONG R61 TO ABERDEEN, LEFT ONTO R57 TO GRAAFF REINET, THEN ALONG THE R61 TO QUEENSTOWN, RIGHT INTO ROBERTSON ROAD, RIGHT INTO CALDERWOOD STREET TO TAXI RANK IN CALDERWOOD STREET QUEENSTOWN, INTO R61 TO TAXI RANK IN UMTATA AND RETURN ALONG THE SAME ROUTE. 060 KHAYELITSHA - MDANTSANE _____ FROM KHAYELITSHA LEFT INTO MEW WAY, LEFT ONTO R300, RIGHT ONTO N1 ALONG Ν1 TO BEAUFORT WEST RIGHT ONTO R61 TO ABERDEEN, RIGHT ONTO R63 TO KEISKAMMAHOEK, PROCEED ALONG R352 TO TANDALA, LEFT ONTO N2 TO KING WILLIAMS TOWN, RIGHT INTO WELLINGTON STREET TO TAXI RANK IN KING WILLIAMS TOWN, MDANTSANE AND RETURN THE SAME ROUTE. 061 KHAYELITSHA - MDANTSANE _____ FROM KHAYELITSHA LEFT INTO MEW WAY, RIGHT ONTO N2, PAST SOMERSET WEST, GRABOUW, CALEDON, SWELLENDAM, RIVERSDALE, GEORGE, KNYSNA, HUMANSDORP, PORT ELIZABETH, GRAHAMSTOWN TO FISH RIVER NEAR PEDDIE AND RAY TO KING WILLIAMS TOWN MDANTSANE AND RETURN THE SAME ROUTE. E97 KHAYELITSHA - MDANTSANE _____ FROM TAXI RANK AT THE TREK GARAGE IN KHAYELITSHA, INTO LANSDOWNE ROAD, LEFT INTO MEW WAY, RIGHT ONTO N2, ALONG N2 TO PORT ELIZABETH, INTO R72, ALONG R72 TO TAXI RANK IN MDANTSANE AND RETURN ALONG THE SAME ROUTE SUBJECT TO THE CONDITION THAT ON THE FORWARD JOURNEY NO PASSENGERS ARE PICKED -UP AFTER LEAVING KHAYELITSHA AND ON THE RETURN JOURNEY NO PASSENGERS ARE DROPPED-OFF BEFORE REACHING KHAYELITSHA. M51 KHAYELITSHA - MATATIELE _____ FROM TAXI RANK AT THE TREK GARAGE IN LANSDOWNE ROAD KHAYELITSHA, LEFT INTO MEW-WAY, LEFT ONTO R300, ONTO N1 ALONG N1 TO BEAUFORT WEST, INTO DONKIN STREET, RIGHT INTO VOORTREKKER STREET, INTO R61 TO ABERDEEN, LEFT ONTO R57 TO GRAAF REINET, LEFT ONTO N10 TO MIDDELBURG, LEFT ONTO R58 TO STEYNSBURG, MOLTENO, DORDRECHT, ELLIOT, INDWE, MACLAER, MOUNT FLETCHER STRAIGHT TO MATATIELE AND RETURN THE SAME ROUTE. E20 KHAYELITSHA - TSOLO _____ FROM TAXI RANK AT THE TREK GARAGE KHAYELITSHA, INTO LANSDOWNE ROAD, LEFT INTO MEW WAY, LEFT ONTO N2, ALONG N2, LEFT ONTO R300 TOWARDS N1, ONTO N1, ALONG N1 TO RICHMOND, RIGHT ONTO R398, ALONG R398 TO MIDDELBURG, ONTO R56, ALONG R56 TO INDWE, RIGHT ONTO R396, ALONG R396 TO TAXI RANK AT TSOLO AND RETURN ALONG THE SAME ROUTE. F61 KHAYELITSHA - TELLE BRIDGE FROM TAXI RANK AT TREK GARAGE IN LANSDOWNE ROAD KHAYELITSHA, LEFT INTO MEW WAY, LEFT ONTO N2, ALONG N2 TO R300, ONTO R300 TO N1, ONTO N1 TO COLESBERG, RIGHT ONTO R58 TO LADY GREY, RIGHT ONTO R393 TO STERKSPRUIT ONTO PALMIET AT

TELLE BRIDGE AND RETURN ALONG THE SAME ROUTE. KHAYELITSHA - EAST LONDON _____ FROM KHAYELITSHA, LEFT ONTO R300, ONTO N1, ALONG N1, TO BEAUFORT WEST, RIGHT INTO R61 TOWARDS GRAAF REINET, PEASTON, THROUGH JANSENVILLE, SOMERSET, BISHO, MDANTSANE, EAST LONDON AND RETURN THE SAME ROUTE. KHAYELITSHA - JOHNANNESBURG FROM KHAYELITSHA INTO MEW WAY, RIGHT INTO N2 LEFT TO R300 ONTO N1 ALONG Ν1 TO LAINGSBURG, BEAUFORT WEST STRAIGHT INTO N1, THREE SISTER, TURN LEFT N12 VICTORIA WEST BRITSTOWN, HOPE TOWN, BLOEMHOF, KIMBERLEY, WARRENTON, HOPSTAD, VENTERSDORP, POTCHEFSTROOM, JOHANNESBURG AND RETURN. OP.8246283. (2) MANTYI MSOKOLO WILLIAM MW ID NO 5311125328084. (3) DISTRICT: WYNBERG. POSTAL ADDRESS: 64 HLANKOMO STREET, ELITHA PARK, KHAYELITSHA, 7784 C/O CODETA - KHAYELITSHA CODETA KUWAIT RANK; SOLOMON, TSHUKU AVE; TRUST FUND OFFICE, SITE C; KHAYELITSHA, 7784. (4) ADDITIONAL AUTHORITY, PERMIT NO. 1625982/3 FROM MANTYI MSOKOLO WILLIAM MW (15 X PASSENGERS, DISTRICT: WYNBERG). (5) 1 X 15 PASSENGERS. (6) THE CONVEYANCE OF TAXI PASSENGERS. (7) AUTHORITY: Permit No. 1625982/3 473 - KHAYELITSHA - SEA POINT FROM TAXI RANK AT SITE C KHAYELITSHA, LEFT INTO LANSDOWNE ROAD TOWARDS MEW WAY, LEFT AT TRAFFIC SIGNAL AT MEW WAY, LEFT ONTO N2, PROCEED ALONG N2 WHICH BECOMES SETTLERS WAY, ALONG SETTLERS WAY, EASTERN BOULEVARD, INTO TABLE BAY BOULEVARD, INTO TABLE BAY BOULEVARD, RIGHT INTO WESTERN BOULEVARD, ALONG WESTERN BOULEVARD, LEFT INTO ASHSTEAD ROAD, RIGHT INTO MAIN ROAD TO REGENT STREET, RIGHT INTO QUEENS ROAD SEA POINT AND RETURN AS FOLLOWS: INTO REGENT STREET, INTO MAIN ROAD, ALONG MAIN ROAD WHICH BECOMES SOMERSET ROAD, LEFT INTO BUITENGRACHT STREET, RIGHT INTO HANS STRIJDOM AVE, LEFT INTO HEERENGRACHT, RIGHT6 INTO HERTZOG BUOLEVARD, RIGHT INTO OSWALD PIROW STREET, RIGHT INTO TOP DECK CAPE TOWN RAILWAY STATION, LEFT INTO OSWALD PIROW STREET, RIGHT INTO EASTERN BOULEVARD, SETTLERS WAY N2, MEW WAY, LANSDOWNE ROAD TO SITE C KHAYELITSHA SUBJECT TO THE FOLLOWING CONDITION: (1) THAT PASSENGERS ARE NOT PICKED UP IN SEA POINT; (2) SUBJECT TO THE CONDITION THAT PASSENGERS ARE ONLY PICKED UP AT TOP DECK CAPE TOWN RAILWAY STATION ON THE RETURN JOURNEY AND (3) SUBJECT TO THE CONDITION THAT NO PASSENGERS ARE SET DOWN OR PICKED-UP ON WESTERN BOULEVARD. E98 KHAYELITSHA - UMTATA _____ FROM THE TAXI RANK AT THE TREK GARAGE IN LANSDOWNE ROAD KHAYELITSHA, LEFT INTO MEW WAY, LEFT ONTO R300, ONTO N1, ALONG N1 TO BEAUFORT WEST, INTO DONKIN STREET, RIGHT INTO VOORTREKKER STREET, INTO R61, ALONG R61 TO ABERDEEN, LEFT ONTO R57 TO GRAAFF REINET, THEN ALONG THE R61 TO OUEENSTOWN, RIGHT INTO ROBERTSON ROAD, RIGHT INTO CALDERWOOD STREET TO TAXI RANK IN CALDERWOOD STREET QUEENSTOWN, INTO R61 TO TAXI RANK IN UMTATA AND RETURN ALONG THE SAME ROUTE. 060 KHAYELITSHA - MDANTSANE

FROM KHAYELITSHA LEFT INTO MEW WAY RIGHT ONTO N2, PAST SOMERSET WEST, GRABOUW, CALEDON, SWELLENDAM. RIVERSDALE, GEORGE, KNYSNA. HUMANSDORP, PORT ELIZABETH, GRAHAMSTOWN TO FISH RIVER NEAR PEDDIE AND RAY TO KING WILLIAMS TOWN MADANTSANE AND RETURN THE SAME ROUTE. E20 KHAYELITHSA - TSOLO _____ FROM KHAYELITSHA LEFT INTO MEW WAY ONTO R300 ONTO N1 ALONG N1 TO BEAUFORT WEST DONKIN STREET RIGHT INTO VOORTREKKER ROAD INTO R61 TO ABERDEEN LEFT ONTO R57 TO GRAAF REINET LEFT ONTO N10 TO MIDDLEBURG LEFT ONTO R58 TO STEYNSBURG, NOLTENO, DORDRECHT, ELLIOT, INDWE, MACLEAR TSOLO AND RETURN THE SAME ROUTE. 062 KHAYELISHA - UMTATA _____ FROM KHAYELITSHA LEFT ONTO R300 ONTO N1 ALONG N1 TO BEAUFORT WEST RIGHT INTO R61 TOWARDS GRAAF REINET, PEARSTON THROUGH JANSENVILLE, SOMERSET EAST. ADELAIDE, ALICE, FORT BEAUFORT, MADALA, ALICE, KING WILLIAMS TOWN, BISHO, MDANTSANE, EAST LONDON AND RETURN THE SAME ROUTE. 064 KHAYELITHSA - EAST LONDON _____ FROM KHAYELITSHA LEFT INTO MEW WAY RIGHT ONTO N2, PAST SOMERSET WEST, GRABOUW, CALEDON, SWELLENDAM, RIVERSDALE, GEORGE, KNYSNA, HUMANSDORP, PORT ELIZABETH, GRAHAMSTOWN, FORT BEAUFORT, ALICE, KING WILLIAMS TOWN, MDANTSANE, EAST LONDON AND RETURN THE SAME ROUTE. ADDITIONAL AUTHORITY _____ L80 KHAYELITSHA - WILLOWVALE _____ FROM TAXI RANK AT THE TREK GARAGE IN LANSDOWNE ROAD KHAYELITSHA, LEFT TNTO MEW WAY, LEFT ONTO R300, ONTO N1 ALONG N1 TO BEAUFORT WEST, INTO DONKIN STREET, RIGHT INTO VOORTREKKER STREET, INTO R61, ALONG R61 TO ABERDEEN, LEFT ONTO R57 TO GRAAFF REINET, THEN ALONG THE R61 TO QUEENSTOWN, COFIMVABA, TSOMO, NGQAMAKHWE, BUTTERWORTH, IDUTYWA STRAIGHT TO WILLOWVALE AND RETURN. 537 KHAYELITSHA - EAST LONDON _____ FROM THE TREK GARAGE IN LANSDOWNE ROAD KHAYELITSHA, LEFT INTO MEW WAY, LEFT ONTO N2, LEFT ONTO R300, ONTO N1, ALONG N1 UNTIL BEAUFORT WEST, RIGHT TNTO R61, ALONG R61 TOWARDS GRAAFF REINETTE, TURN RIGHT TO PORT ELIZABETH, THROUGH JANSENVILLE, SOMERSET EAST, ADELAIDE, FORT BEAUFORT, MADALA, ALICE, KING WILLIAMS TOWN TO EAST LONDON AND RETURN ALONG THE SAME ROUTE. C38 KHAYELITSHA - QUEENSTOWN ------FROM THE TAXI RANK AT THE TREK GARAGE IN LANSDOWNE ROAD KHAYELITSHA, LEFT INTO MEW WAY, LEFT ONTO R300, ONTO N1, ALONG N1 TO BEAUFORT WEST, INTO DONKIN STREET, RIGHT INTO VOORTREKKER STREET, INTO R61, ALONG R61 TO ABERDEEN, LEFT ONTO R57 TO GRAAFF REINET, THEN ALONG THE R61 TO OUEENSTOWN,

RIGHT INTO ROBERTSON ROAD, RIGHT INTO CALDERWOOD STREET TO TAXI RANK IN

CALDERWOOD STREET QUEENSTOWN AND RETURN ALONG THE SAME ROUTE. F55 KHAYELITSHA - KING WILLIAMSTOWN -------FROM TAXI RANK AT THE TREK GARAGE IN KHAYELITSHA, INTO LANSDOWNE ROAD, LEFT INTO MEW WAY, RIGHT ONTO N2, ALONG N2 TO KING WILLIAMSTOWN AND RETURN ALONG THE SAME ROUTE. L79 KHAYELITSHA - LADY FRERE _____ FROM TAXI RANK AT THE TREK GARAGE IN LANSDOWNE ROAD KHAYELITSHA, LEFT INTO MEW WAY, LEFT ONTO R300, ONTO N1 ALONG N1 TO BEAUFORT WEST INTO DONKIN STREET, RIGHT INTO VOORTREKKER STREET, INTO R61, ALONG R61 TO ABERDEEN, LEFT ONTO R57 TO GRAAF REINET, THEN ALONG THE R61 TO QUEENSTOWN, STRAIGHT TO LADY FRERE AND RETURN THE SAME ROUTE. E9 KHAYELITSHA - EAST LONDON _____ FROM TAXI RANK AT THE TREK GARAGE IN KHAYELITSHA, INTO LANSDOWNE ROAD, LEFT INTO MEW WAY, RIGHT ONTO N2, ALONG N2 TO KING WILLIAMSTOWN, ALONG N2 TO THE AMALINDA OFF-RAMP IN EAST LONDON, PROCEED ALONG THE OFF-RAMP TO THE STOP STREET, TURN RIGHT INTO VOORTREKKER ROAD AND PROCEED ALONG VOORTREKKER ROAD WHICH BECOMES AMALINDA MAIN ROAD TO THE FRERE HOSPITAL, TURN RIGHT INTO LENNOX ROAD AND PROCEED TO THE 4 WAY STOP AT THE ORIENTAL PLAZA, PROCEED ALONG MILNER ROAD TO THE STOP STREET, TURN RIGHT INTO ST. JOHN'S ROAD TO THE ROBOT, THEN TURN LEFT INTO NORTH WEST EXPRESS WAY, PROCEED ALONG NORTH WEST EXPRESS WAY WHICH BECOMES BUFFALO STREET, TURN INTO EAST LONDON TAXI CITY RANK AND RETURN. 060 KHAYELITSHA - MDANTSANE -------FROM KHAYELITSHA LEFT INTO MEW WAY, LEFT ONTO R300, RIGHT ONTO N1 ALONG Ν1 TO BEAUFORT WEST RIGHT ONTO R61 TO ABERDEEN, RIGHT ONTO R63 TO KEISKAMMAHOEK, PROCEED ALONG R352 TO TANDALA, LEFT ONTO N2 TO KING WILLIAMS TOWN, RIGHT INTO WELLINGTON STREET TO TAXI RANK IN KING WILLIAMS TOWN, MDANTSANE AND RETURN THE SAME ROUTE. 061 KHAYELITSHA - MDANTSANE ------FROM KHAYELITSHA LEFT INTO MEW WAY, RIGHT ONTO N2, PAST SOMERSET WEST, GRABOUW, CALEDON, SWELLENDAM, RIVERSDALE, GEORGE, KNYSNA, HUMANSDORP, PORT ELIZABETH, GRAHAMSTOWN TO FISH RIVER NEAR PEDDIE AND RAY TO KING WILLIAMS TOWN MDANTSANE AND RETURN THE SAME ROUTE. E97 KHAYELITSHA - MDANTSANE _____ FROM TAXI RANK AT THE TREK GARAGE IN KHAYELITSHA, INTO LANSDOWNE ROAD, LEFT INTO MEW WAY, RIGHT ONTO N2, ALONG N2 TO PORT ELIZABETH, INTO R72, ALONG R72 TO TAXI RANK IN MDANTSANE AND RETURN ALONG THE SAME ROUTE SUBJECT TO THE CONDITION THAT ON THE FORWARD JOURNEY NO PASSENGERS ARE PICKED -UP AFTER LEAVING KHAYELITSHA AND ON THE RETURN JOURNEY NO PASSENGERS ARE DROPPED-OFF BEFORE REACHING KHAYELITSHA. M51 KHAYELITSHA - MATATIELE

FROM TAXI RANK AT THE TREK GARAGE IN LANSDOWNE ROAD KHAYELITSHA, LEFT TNTO MEW-WAY, LEFT ONTO R300, ONTO N1 ALONG N1 TO BEAUFORT WEST, INTO DONKIN STREET, RIGHT INTO VOORTREKKER STREET, INTO R61 TO ABERDEEN, LEFT ONTO R57 TO GRAAF REINET, LEFT ONTO N10 TO MIDDELBURG, LEFT ONTO R58 TO STEYNSBURG, MOLTENO, DORDRECHT, ELLIOT, INDWE, MACLAER, MOUNT FLETCHER STRAIGHT TO MATATIELE AND RETURN THE SAME ROUTE. E20 KHAYELITSHA - TSOLO _____ FROM TAXI RANK AT THE TREK GARAGE KHAYELITSHA, INTO LANSDOWNE ROAD, LEFT INTO MEW WAY, LEFT ONTO N2, ALONG N2, LEFT ONTO R300 TOWARDS N1, ONTO N1, ALONG N1 TO RICHMOND, RIGHT ONTO R398, ALONG R398 TO MIDDELBURG, ONTO R56. ALONG R56 TO INDWE, RIGHT ONTO R396, ALONG R396 TO TAXI RANK AT TSOLO AND RETURN ALONG THE SAME ROUTE. F61 KHAYELITSHA - TELLE BRIDGE _____ FROM TAXI RANK AT TREK GARAGE IN LANSDOWNE ROAD KHAYELITSHA, LEFT INTO MEW WAY, LEFT ONTO N2, ALONG N2 TO R300, ONTO R300 TO N1, ONTO N1 TO COLESBERG, RIGHT ONTO R58 TO LADY GREY, RIGHT ONTO R393 TO STERKSPRUIT ONTO PALMIET AΤ TELLE BRIDGE AND RETURN ALONG THE SAME ROUTE. KHAYELITSHA - EAST LONDON _____ FROM KHAYELITSHA, LEFT ONTO R300, ONTO N1, ALONG N1, TO BEAUFORT WEST, RIGHT INTO R61 TOWARDS GRAAF REINET, PEASTON, THROUGH JANSENVILLE, SOMERSET, BISHO, MDANTSANE, EAST LONDON AND RETURN THE SAME ROUTE. KHAYELITSHA - JOHNANNESBURG _____ FROM KHAYELITSHA INTO MEW WAY, RIGHT INTO N2 LEFT TO R300 ONTO N1 ALONG Ν1 TO LAINGSBURG, BEAUFORT WEST STRAIGHT INTO N1, THREE SISTER, TURN LEFT N12 VICTORIA WEST BRITSTOWN, HOPE TOWN, BLOEMHOF, KIMBERLEY, WARRENTON, HOPSTAD, VENTERSDORP, POTCHEFSTROOM, JOHANNESBURG AND RETURN. OP.8246285. (2) MANTYI MSOKOLO WILLIAM MW ID NO 5311125328084. (3) DISTRICT: WYNBERG. POSTAL ADDRESS: 64 HLANKOMO STREET, ELITHA PARK, KHAYELITSHA, 7784 C/O CODETA - KHAYELITSHA CODETA KUWAIT RANK; SOLOMON, TSHUKU AVE; TRUST FUND OFFICE, SITE C; KHAYELITSHA, 7784. (4) ADDITIONAL AUTHORITY, PERMIT NO. 1709955/2 FROM MANTYI MSOKOLO WILLIAM MW (15 X PASSENGERS, DISTRICT: WYNBERG). (5) 1 X 15 PASSENGERS. (6) THE CONVEYANCE OF TAXI PASSENGERS. (7) AUTHORITY: Permit No. 1709955/2 473 KHAYELITSHA - SEA POINT ------FROM TAXI RANK AT SITE C KHAYELITSHA, LEFT INTO LANSDOWNE ROAD TOWARDS MEW WAY, LEFT AT TRAFFIC SIGNAL AT MEW WAY, LEFT ONTO N2, PROCEED ALONG N2 WHICH BECOMES SETTLERS WAY, ALONG SETTLERS WAY, EASTERN BOULEVARD, INTO TABLE BAY BOULEVARD, RIGHT INTO WESTERN BOULEVARD, ALONG WESTERN BOULEVARD,

LEFT INTO ASHSTEAD ROAD, RIGHT INTO MAIN ROAD TO REGENT STREET, RIGHT TNTO QUEENS ROAD SEA POINT AND RETURN AS FOLLOWS: INTO REGENT STREET, INTO MAIN ROAD, ALONG MAIN ROAD WHICH BECOMES SOMERSET ROAD, LEFT INTO BUITENGRACHT STREET, RIGHT INTO HANS STRIJDOM AVE, LEFT INTO HEERENGRACHT, RIGHT INTO HERTZOG BOULEVARD, RIGHT INTO OSWALD PIROW STREET, RIGHT INTO TOP DECK CAPE TOWN RAILWAY STATION, LEFT INTO OSWALD PIROW STREET, RIGHT INTO EASTERN BOULEVARD, SETTLERS WAY, N2, MEW WAY, LANSDOWNE ROAD TO SITE C KHAYELITSHA.SUBJECT ТΟ THE FOLLOWING CONDITION: 1) THAT PASSENGERS ARE NOT PICKED UP IN SEA POINT, 2) SUBJECT TO THE CONDITION THAT PASSENGERS ARE ONLY PICKED UP AT TOP DECK CAPE TOWN RAILWAY STATION ON THE RETURN JOURNEY AND 3) SUBJECT TO THE CONDITION THAT NO PASSENGERS ARE SET DOWN OR PICKED-UP ON WESTERN BOULEVARD. 607 KHAYELITSHA - CAPE TOWN _____ FROM TAXI RANK AT SITE C, KHAYELITSHA, RIGHT INTO HOZA STREET, LEFT INTO LANSDOWNE ROAD TOWARDS MEW WAY, LEFT AT TRAFFIC SIGNAL AT MEW WAY, LEFT ONTO N2, PROCEED ALONG N2 WHICH BECOMES SETTLERS WAY, ALONG SETTLERS WAY, INTO EASTERN BOULEVARD, LEFT INTO OSWALD PIROW STREET, RIGHT INTO TOP DECK CAPE TOWN RAILWAY STATION CAPE TOWN AND RETURN ALONG THE SAME ROUTE SUBJECT TO THE CONDITION THAT ON THE FORWARD JOURNEY NO PASSENGERS ARE PICKED-UP OR SET DOWN AFTER THE VEHICLE HAS LEFT KHAYELITSHA AND ONLY DROPPED-OFF AT TOP DECK CAPE TOWN RAILWAY STATION AND ON THE RETURN JOURNEY NO PASSENGERS BE PICKED-UP AFTER LEAVING TOP DECK CAPE TOWN RAILWAY STATION AND ONLY DROPPED-OFF AFTER REACHING KHAYELITSHA. D27 KHAYELITSHA - SEA POINT _____ FROM TAXI RANK AT SITE C KHAYELITSHA, LEFT INTO LANSDOWNE ROAD, LEFT INTO MEW WAY, LEFT ONTO N2, PROCEED ALONG N2 WHICH BECOMES SETTLERS WAY, ALONG SETTLERS WAY, INTO EASTERN BOULEVARD, INTO TABLE BAY BOULEVARD, INTO BUITENGRACHT STREET, RIGHT INTO SOMERSET ROAD, ALONG MAIN ROAD, INTO REGENT STREET SEA POINT AND RETURN AS FOLLOWS: INTO REGENT STREET, INTO MAIN ROAD, INTO SOMERSET ROAD, LEFT INTO BUITENGRACHT STREET, RIGHT INTO HANS STRIJDOM AVE, LEFT INTO HEERENGRACHT ROAD, RIGHT INTO HERTZOG BOULEVARD, RIGHT INTO OSWALD PIROW STREET, RIGHT INTO TOP DECK CAPE TOWN RAILWAY STATION CAPE TOWN, LEFT INTO OSWALD PIROW STREET, RIGHT INTO EASTERN BOULEVARD, INTO SETTLERS WAY, INTO MEW WAY, INTO LANSDOWNE ROAD TO TAXI RANK AT SITE C KHAYELITSHA SUBJECT TO THE FOLLOWING CONDITION: 1) THAT PASSENGERS ARE NOT PICKED UP IN SEA POINT, 2) SUBJECT TO THE CONDITION THAT PASSENGERS ARE ONLY PICKED UP AT TOP DECK CAPE TOWN RAILWAY STATION ON THE RETURN JOURNEY AND 3) SUBJECT

106 No. 35418

TO THE CONDITION THAT NO PASSENGERS ARE SET DOWN OR PICKED-UP ON WESTERN BOULEVARD. E79 KUWAIT - HARARE _____ FROM TAXI RANK IN SITE C KUWAIT, LEFT INTO SOLOMON TSHUKU STREET, LEFT INTO MAPHONGWANA AVE, RIGHT INTO LANSDOWNE ROAD, INTO LUZUKO AND DRIFTSAND, TNTO OLD FAURE ROAD, BACK INTO LANSDOWNE ROAD, RIGHT INTO MEW WAY, LEFT INTO PAMA ROAD, RIGHT INTO KUSANA ROAD, RIGHT INTO MAKABENI ROAD, LEFT INTO SPINE ROAD, LEFT INTO NTLAZANE ROAD, RIGHT INTO STEVE BIKO ROAD, LEFT INTO BUKWAYO ROAD, RIGHT INTO NCUMO ROAD, RIGHT INTO FUNZA STREET, INTO KUYASA, INTO WALTER SISULU ROAD, INTO MAKAYA OSCAR MPETHA, INTO TAMBO ROAD, INTO BATANDWA NDONDO ROAD TO HARARE AND RETURN ALONG THE SAME ROUTE. E80 KUWAIT - MAKAZA _____ FROM TAXI RANK IN SITE C KUWAIT, LEFT INTO SOLOMON TSHUKU STREET, LEFT TNTO MAPHONGWANA AVE, RIGHT INTO LANSDOWNE ROAD, INTO LUZUKO AND DRIFTSAND, INTO OLD FAURE ROAD, BACK INTO LANSDOWNE ROAD, RIGHT INTO MEW WAY, LEFT INTO PAMA ROAD, RIGHT INTO KUSANA ROAD, RIGHT INTO MAKABENI ROAD, LEFT INTO SPINE ROAD, INTO LWANDLE DRIVE, INTO ALBERTINA SISULU, INTO MONGEZI ROAD, INTO LAWULO, RIGHT INTO LANSDOWNE ROAD, INTO TUTU AVE, RIGHT INTO LINDELA ROAD TO MAKAZA AND RETURN ALONG THE SAME ROUTE. E81 KUWAIT - MACASSAR _____ FROM TAXI RANK IN SITE C KUWAIT, RIGHT INTO SOLOMON TSHUKU STREET, LEFT INTO LANSDOWNE ROAD, RIGHT INTO MEW WAY, LEFT INTO PAMA ROAD, LEFT INTO BONGA DRIVE (M45), INTO SULANI DRIVE, INTO NYATHI AVE, INTO LANSDOWNE ROAD, RIGHT INTO FUKUTHA ROAD, INTO CEKECHA ROAD TO MACASSAR AND RETURN ALONG THESAME ROUTE. E98 KHAYELITSHA - UMTATA _____ FROM THE TAXI RANK AT THE TREK GARAGE IN LANSDOWNE ROAD KHAYELITSHA, LEFT INTO MEW WAY, LEFT ONTO R300, ONTO N1, ALONG N1 TO BEAUFORT WEST, INTO DONKIN STREET, RIGHT INTO VOORTREKKER STREET, INTO R61, ALONG R61 TO ABERDEEN, LEFT ONTO R57 TO GRAAFF REINET, THEN ALONG THE R61 TO OUEENSTOWN, RIGHT INTO ROBERTSON ROAD, RIGHT INTO CALDERWOOD STREET TO TAXI RANK IN CALDERWOOD STREET QUEENSTOWN, INTO R61 TO TAXI RANK IN UMTATA AND RETURN ALONG THE SAME ROUTE. 060 KHAYELITSHA - MDANTSANE _____ FROM KHAYELITHSA LEFT INTO MEW WAY RIGHT ONTO N2 PAST SOMERSET WEST, GRABOUW, CALEDON, SWELLENDAM, RIVERSDALE, GEORGE, KNYSNA, HUMANSDORP, PORT ELIZABETH, GRAHAMSTOWN TO FISH RIVER NEAR PEDDIE AND RAY TO KING WILLIAMS TOWN MDANTSANE AND RETURN THE SAME ROUTE. E20 KHAYELITHSA - TSOLO _____ FROM KHAYELITSHA LEFT INTO MEW WAY ONTO R300 ONTO N1 ALONG N1 TO BEAUFORT WEST INTO DONKIN STREET RIGHT INTO VOORTREKKER ROAD INTO R61 TO ABERDEEN LEFT ONTO R57 TP GRAAFF REINET LEFT ONTO N10 TO MIDDLENBURG LEFT ONTO R58

TO STEYNSBURG, MOLTENO, DORDRECHT, ELLOIT, INDWE, MACLEAR, TSOLO AND RETURN THE SAME ROUTE. 062 KHAYELITSHA - UMTATA _____ FROM KHAYELITSHA LEFT ONTO R300 ONTO N1 ALONG N1 TO BEAFORT WEST RIGHT ONTO R61 TOWARDS GRAAF REINET, PEARSTON, THROUGH JANSENVILLE, SOMERSET EAST, ADELAIDE, ALICE, FORT BEAUFORT, MADALA, ALICE, KING WILLIAMS TOWN, BISHO, MDANTSANE, EAST LONDON AND RETURN THE SAME ROUTE. 064 KHAYELITSHA - EAST LONDON -----FROM KHAYELITSHA LEFT INTO MEW WAY RIGHT ONTO N2 PAST SOMERSET WEST, GRABOUW, CALEDON, SWELLENDAM, RIVERSDALE, GEORGE, KNYSNA, HUMANSDORP, PORT ELIZABETH, GRAHAMSTOWN, FORT BEAUFORT, ALICE, KING WILLIAMS TOWN, MDANTSANE, EAST LONDON AND RETURN THE SAME ROUTE. ADDITIONAL AUTHORITY _____ L80 KHAYELITSHA - WILLOWVALE FROM TAXI RANK AT THE TREK GARAGE IN LANSDOWNE ROAD KHAYELITSHA, LEFT TNTO MEW WAY, LEFT ONTO R300, ONTO N1 ALONG N1 TO BEAUFORT WEST, INTO DONKIN STREET, RIGHT INTO VOORTREKKER STREET, INTO R61, ALONG R61 TO ABERDEEN, LEFT ONTO R57 TO GRAAFF REINET, THEN ALONG THE R61 TO QUEENSTOWN, COFIMVABA, TSOMO, NGQAMAKHWE, BUTTERWORTH, IDUTYWA STRAIGHT TO WILLOWVALE AND RETURN. 537 KHAYELITSHA - EAST LONDON _____ FROM THE TREK GARAGE IN LANSDOWNE ROAD KHAYELITSHA, LEFT INTO MEW WAY, LEFT ONTO N2, LEFT ONTO R300, ONTO N1, ALONG N1 UNTIL BEAUFORT WEST, RIGHT INTO R61, ALONG R61 TOWARDS GRAAFF REINETTE, TURN RIGHT TO PORT ELIZABETH, THROUGH JANSENVILLE, SOMERSET EAST, ADELAIDE, FORT BEAUFORT, MADALA, ALICE. KING WILLIAMS TOWN TO EAST LONDON AND RETURN ALONG THE SAME ROUTE. C38 KHAYELITSHA - QUEENSTOWN _____ FROM THE TAXI RANK AT THE TREK GARAGE IN LANSDOWNE ROAD KHAYELITSHA, LEFT INTO MEW WAY, LEFT ONTO R300, ONTO N1, ALONG N1 TO BEAUFORT WEST, INTO DONKIN STREET, RIGHT INTO VOORTREKKER STREET, INTO R61, ALONG R61 TO ABERDEEN, LEFT ONTO R57 TO GRAAFF REINET, THEN ALONG THE R61 TO QUEENSTOWN, RIGHT INTO ROBERTSON ROAD, RIGHT INTO CALDERWOOD STREET TO TAXI RANK IN CALDERWOOD STREET QUEENSTOWN AND RETURN ALONG THE SAME ROUTE. F55 KHAYELITSHA - KING WILLIAMSTOWN FROM TAXI RANK AT THE TREK GARAGE IN KHAYELITSHA, INTO LANSDOWNE ROAD, LEFT INTO MEW WAY, RIGHT ONTO N2, ALONG N2 TO KING WILLIAMSTOWN AND RETURN ALONG THE SAME ROUTE. L79 KHAYELITSHA - LADY FRERE _____

FROM TAXI RANK AT THE TREK GARAGE IN LANSDOWNE ROAD KHAYELITSHA, LEFT TNTO MEW WAY, LEFT ONTO R300, ONTO N1 ALONG N1 TO BEAUFORT WEST INTO DONKIN STREET, RIGHT INTO VOORTREKKER STREET, INTO R61, ALONG R61 TO ABERDEEN, LEFT ONTO R57 TO GRAAF REINET, THEN ALONG THE R61 TO QUEENSTOWN, STRAIGHT TO LADY FRERE AND RETURN THE SAME ROUTE. E9 KHAYELITSHA - EAST LONDON FROM TAXI RANK AT THE TREK GARAGE IN KHAYELITSHA, INTO LANSDOWNE ROAD, LEFT INTO MEW WAY, RIGHT ONTO N2, ALONG N2 TO KING WILLIAMSTOWN, ALONG N2 TO THE AMALINDA OFF-RAMP IN EAST LONDON, PROCEED ALONG THE OFF-RAMP TO THE STOP STREET, TURN RIGHT INTO VOORTREKKER ROAD AND PROCEED ALONG VOORTREKKER ROAD WHICH BECOMES AMALINDA MAIN ROAD TO THE FRERE HOSPITAL, TURN RIGHT INTO LENNOX ROAD AND PROCEED TO THE 4 WAY STOP AT THE ORIENTAL PLAZA, PROCEED ALONG MILNER ROAD TO THE STOP STREET, TURN RIGHT INTO ST. JOHN'S ROAD TO THE ROBOT, THEN TURN LEFT INTO NORTH WEST EXPRESS WAY, PROCEED ALONG NORTH WEST EXPRESS WAY WHICH BECOMES BUFFALO STREET, TURN INTO EAST LONDON TAXI CITY RANK AND RETURN. 060 KHAYELITSHA - MDANTSANE -------FROM KHAYELITSHA LEFT INTO MEW WAY, LEFT ONTO R300, RIGHT ONTO N1 ALONG Ν1 TO BEAUFORT WEST RIGHT ONTO R61 TO ABERDEEN, RIGHT ONTO R63 TO KEISKAMMAHOEK, PROCEED ALONG R352 TO TANDALA, LEFT ONTO N2 TO KING WILLIAMS TOWN, RIGHT INTO WELLINGTON STREET TO TAXI RANK IN KING WILLIAMS TOWN, MDANTSANE AND RETURN THE SAME ROUTE. 061 KHAYELITSHA - MDANTSANE FROM KHAYELITSHA LEFT INTO MEW WAY, RIGHT ONTO N2, PAST SOMERSET WEST, GRABOUW, CALEDON, SWELLENDAM, RIVERSDALE, GEORGE, KNYSNA, HUMANSDORP, PORT ELIZABETH, GRAHAMSTOWN TO FISH RIVER NEAR PEDDIE AND RAY TO KING WILLIAMS TOWN MDANTSANE AND RETURN THE SAME ROUTE. E97 KHAYELITSHA - MDANTSANE ------FROM TAXI RANK AT THE TREK GARAGE IN KHAYELITSHA, INTO LANSDOWNE ROAD, LEFT INTO MEW WAY, RIGHT ONTO N2, ALONG N2 TO PORT ELIZABETH, INTO R72, ALONG R72 TO TAXI RANK IN MDANTSANE AND RETURN ALONG THE SAME ROUTE SUBJECT TO THE CONDITION THAT ON THE FORWARD JOURNEY NO PASSENGERS ARE PICKED -UP AFTER LEAVING KHAYELITSHA AND ON THE RETURN JOURNEY NO PASSENGERS ARE DROPPED-OFF BEFORE REACHING KHAYELITSHA. M51 KHAYELITSHA - MATATIELE _____. FROM TAXI RANK AT THE TREK GARAGE IN LANSDOWNE ROAD KHAYELITSHA, LEFT INTO MEW-WAY, LEFT ONTO R300, ONTO N1 ALONG N1 TO BEAUFORT WEST, INTO DONKIN STREET, RIGHT INTO VOORTREKKER STREET, INTO R61 TO ABERDEEN, LEFT ONTO R57 TO GRAAF REINET, LEFT ONTO N10 TO MIDDELBURG, LEFT ONTO R58 TO STEYNSBURG, MOLTENO, DORDRECHT, ELLIOT, INDWE, MACLAER, MOUNT FLETCHER STRAIGHT TO MATATIELE AND RETURN THE SAME ROUTE.

E20 KHAYELITSHA - TSOLO _____ FROM TAXI RANK AT THE TREK GARAGE KHAYELITSHA, INTO LANSDOWNE ROAD, LEFT INTO MEW WAY, LEFT ONTO N2, ALONG N2, LEFT ONTO R300 TOWARDS N1, ONTO N1, ALONG N1 TO RICHMOND, RIGHT ONTO R398, ALONG R398 TO MIDDELBURG, ONTO R56. ALONG R56 TO INDWE, RIGHT ONTO R396, ALONG R396 TO TAXI RANK AT TSOLO AND RETURN ALONG THE SAME ROUTE. F61 KHAYELITSHA - TELLE BRIDGE ------FROM TAXI RANK AT TREK GARAGE IN LANSDOWNE ROAD KHAYELITSHA, LEFT INTO MEW WAY, LEFT ONTO N2, ALONG N2 TO R300, ONTO R300 TO N1, ONTO N1 TO COLESBERG, RIGHT ONTO R58 TO LADY GREY, RIGHT ONTO R393 TO STERKSPRUIT ONTO PALMIET AТ TELLE BRIDGE AND RETURN ALONG THE SAME ROUTE. KHAYELITSHA - EAST LONDON FROM KHAYELITSHA, LEFT ONTO R300, ONTO N1, ALONG N1, TO BEAUFORT WEST, RIGHT INTO R61 TOWARDS GRAAF REINET, PEASTON, THROUGH JANSENVILLE, SOMERSET, BISHO, MDANTSANE, EAST LONDON AND RETURN THE SAME ROUTE. KHAYELITSHA - JOHNANNESBURG _____ FROM KHAYELITSHA INTO MEW WAY, RIGHT INTO N2 LEFT TO R300 ONTO N1 ALONG Ν1 TO LAINGSBURG, BEAUFORT WEST STRAIGHT INTO N1, THREE SISTER, TURN LEFT N12 VICTORIA WEST BRITSTOWN, HOPE TOWN, BLOEMHOF, KIMBERLEY, WARRENTON, HOPSTAD, VENTERSDORP, POTCHEFSTROOM, JOHANNESBURG AND RETURN. OP.8246287. (2) MANTYI MSOKOLO WILLIAM MW ID NO 5311125328084. (3) DISTRICT: WYNBERG. POSTAL ADDRESS: 64 HLANKOMO STREET, ELITHA PARK, KHAYELITSHA, 7784 C/O CODETA - KHAYELITSHA CODETA KUWAIT RANK; SOLOMON, TSHUKU AVE; TRUST FUND OFFICE, SITE C; KHAYELITSHA, 7784. (4) ADDITIONAL AUTHORTIY, PERMIT NO. 1716181/2 FROM MANTYI MSOKOLO WILLIAM MW (15 X PASSENGERS, DISTRICT: WYNBERG). (5) 1 X 15 PASSENGERS. (6) THE CONVEYANCE OF TAXI PASSENGERS. (7) AUTHORITY: Permit No. 1716181/2 473 KHAYELITSHA - SEA POINT FROM TAXI RANK AT SITE C KHAYELITSHA, LEFT INTO LANSDOWNE ROAD TOWARDS MEW WAY, LEFT AT TRAFFIC SIGNAL AT MEW WAY, LEFT ONTO N2, PROCEED ALONG N2 WHICH BECOMES SETTLERS WAY, ALONG SETTLERS WAY, EASTERN BOULEVARD, INTO TABLE BAY BOULEVARD, RIGHT INTO WESTERN BOULEVARD, ALONG WESTERN BOULEVARD. LEFT INTO ASHSTEAD ROAD, RIGHT INTO MAIN ROAD TO REGENT STREET, RIGHT INTO QUEENS ROAD SEA POINT AND RETURN AS FOLLOWS: INTO REGENT STREET, INTO MAIN ROAD, ALONG MAIN ROAD WHICH BECOMES SOMERSET ROAD, LEFT INTO BUITENGRACHT STREET, RIGHT INTO HANS STRIJDOM AVE, LEFT INTO HEERENGRACHT, RIGHT INTO HERTZOG BOULEVARD, RIGHT INTO OSWALD PIROW STREET, RIGHT INTO TOP DECK CAPE TOWN RAILWAY STATION, LEFT INTO OSWALD PIROW STREET, RIGHT INTO EASTERN BOULEVARD, SETTLERS WAY, N2, MEW WAY, LANSDOWNE ROAD TO SITE C KHAYELITSHA.SUBJECT ТО

THE FOLLOWING CONDITION: 1) THAT PASSENGERS ARE NOT PICKED UP IN SEA POINT. 2) SUBJECT TO THE CONDITION THAT PASSENGERS ARE ONLY PICKED UP AT TOP DECK CAPE TOWN RAILWAY STATION ON THE RETURN JOURNEY AND 3) SUBJECT TO THE CONDITION THAT NO PASSENGERS ARE SET DOWN OR PICKED-UP ON WESTERN BOULEVARD. 607 KHAYELITSHA - CAPE TOWN -------FROM TAXI RANK AT SITE C, KHAYELITSHA, RIGHT INTO HOZA STREET, LEFT INTO LANSDOWNE ROAD TOWARDS MEW WAY, LEFT AT TRAFFIC SIGNAL AT MEW WAY, LEFT ONTO N2, PROCEED ALONG N2 WHICH BECOMES SETTLERS WAY, ALONG SETTLERS WAY, INTO EASTERN BOULEVARD, LEFT INTO OSWALD PIROW STREET, RIGHT INTO TOP DECK CAPE TOWN RAILWAY STATION CAPE TOWN AND RETURN ALONG THE SAME ROUTE SUBJECT TO THE CONDITION THAT ON THE FORWARD JOURNEY NO PASSENGERS ARE PICKED-UP 0R SET DOWN AFTER THE VEHICLE HAS LEFT KHAYELITSHA AND ONLY DROPPED-OFF AT TOP DECK CAPE TOWN RAILWAY STATION AND ON THE RETURN JOURNEY NO PASSENGERS BE PICKED-UP AFTER LEAVING TOP DECK CAPE TOWN RAILWAY STATION AND ONLY DROPPED-OFF AFTER REACHING KHAYELITSHA. D27 KHAYELITSHA - SEA POINT -----FROM TAXI RANK AT SITE C KHAYELITSHA, LEFT INTO LANSDOWNE ROAD, LEFT INTO MEW WAY, LEFT ONTO N2, PROCEED ALONG N2 WHICH BECOMES SETTLERS WAY, ALONG SETTLERS WAY, INTO EASTERN BOULEVARD, INTO TABLE BAY BOULEVARD, INTO BUITENGRACHT STREET, RIGHT INTO SOMERSET ROAD, ALONG MAIN ROAD, INTO REGENT STREET SEA POINT AND RETURN AS FOLLOWS: INTO REGENT STREET, INTO MAIN ROAD, INTO SOMERSET ROAD, LEFT INTO BUITENGRACHT STREET, RIGHT INTO HANS STRIJDOM AVE, LEFT INTO HEERENGRACHT ROAD, RIGHT INTO HERTZOG BOULEVARD, RIGHT INTO OSWALD PIROW STREET, RIGHT INTO TOP DECK CAPE TOWN RAILWAY STATION CAPE TOWN, LEFT INTO OSWALD PIROW STREET, RIGHT INTO EASTERN BOULEVARD, INTO SETTLERS WAY, INTO MEW WAY, INTO LANSDOWNE ROAD TO TAXI RANK AT SITE C KHAYELITSHA SUBJECT TO THE FOLLOWING CONDITION: 1) THAT PASSENGERS ARE NOT PICKED UP ΙN SEA POINT, 2) SUBJECT TO THE CONDITION THAT PASSENGERS ARE ONLY PICKED UP AT TOP DECK CAPE TOWN RAILWAY STATION ON THE RETURN JOURNEY AND 3) SUBJECT TO THE CONDITION THAT NO PASSENGERS ARE SET DOWN OR PICKED-UP ON WESTERN BOULEVARD. E79 KUWAIT - HARARE _____ FROM TAXI RANK IN SITE C KUWAIT, LEFT INTO SOLOMON TSHUKU STREET, LEFT INTO MAPHONGWANA AVE, RIGHT INTO LANSDOWNE ROAD, INTO LUZUKO AND DRIFTSAND, INTO OLD FAURE ROAD, BACK INTO LANSDOWNE ROAD, RIGHT INTO MEW WAY, LEFT INTO PAMA ROAD, RIGHT INTO KUSANA ROAD, RIGHT INTO MAKABENI ROAD, LEFT INTO

SPINE ROAD, LEFT INTO NTLAZANE ROAD, RIGHT INTO STEVE BIKO ROAD, LEFT INTO BUKWAYO ROAD, RIGHT INTO NCUMO ROAD, RIGHT INTO FUNZA STREET, INTO KUYASA. INTO WALTER SISULU ROAD, INTO MAKAYA OSCAR MPETHA, INTO TAMBO ROAD, INTO BATANDWA NDONDO ROAD TO HARARE AND RETURN ALONG THE SAME ROUTE. E80 KUWAIT - MAKAZA _____ FROM TAXI RANK IN SITE C KUWAIT, LEFT INTO SOLOMON TSHUKU STREET, LEFT INTO MAPHONGWANA AVE, RIGHT INTO LANSDOWNE ROAD, INTO LUZUKO AND DRIFTSAND, INTO OLD FAURE ROAD, BACK INTO LANSDOWNE ROAD, RIGHT INTO MEW WAY, LEFT INTO PAMA ROAD, RIGHT INTO KUSANA ROAD, RIGHT INTO MAKABENI ROAD, LEFT INTO SPINE ROAD, INTO LWANDLE DRIVE, INTO ALBERTINA SISULU, INTO MONGEZI ROAD, INTO LAWULO, RIGHT INTO LANSDOWNE ROAD, INTO TUTU AVE, RIGHT INTO LINDELA ROAD TO MAKAZA AND RETURN ALONG THE SAME ROUTE. E81 KUWAIT - MACASSAR _____ FROM TAXI RANK IN SITE C KUWAIT, RIGHT INTO SOLOMON TSHUKU STREET, LEFT INTO LANSDOWNE ROAD, RIGHT INTO MEW WAY, LEFT INTO PAMA ROAD, LEFT INTO BONGA DRIVE (M45), INTO SULANI DRIVE, INTO NYATHI AVE, INTO LANSDOWNE ROAD, RIGHT INTO FUKUTHA ROAD, INTO CEKECHA ROAD TO MACASSAR AND RETURN ALONG THE SAME ROUTE. ADDITIONAL AUTHORITY _____ L80 KHAYELITSHA - WILLOWVALE ______ FROM TAXI RANK AT THE TREK GARAGE IN LANSDOWNE ROAD KHAYELITSHA, LEFT TNTO MEW WAY, LEFT ONTO R300, ONTO N1 ALONG N1 TO BEAUFORT WEST, INTO DONKIN STREET, RIGHT INTO VOORTREKKER STREET, INTO R61, ALONG R61 TO ABERDEEN, LEFT ONTO R57 TO GRAAFF REINET, THEN ALONG THE R61 TO QUEENSTOWN, COFIMVABA, TSOMO, NGQAMAKHWE, BUTTERWORTH, IDUTYWA STRAIGHT TO WILLOWVALE AND RETURN. 537 KHAYELITSHA - EAST LONDON FROM THE TREK GARAGE IN LANSDOWNE ROAD KHAYELITSHA, LEFT INTO MEW WAY, LEFT ONTO N2, LEFT ONTO R300, ONTO N1, ALONG N1 UNTIL BEAUFORT WEST, RIGHT INTO R61, ALONG R61 TOWARDS GRAAFF REINETTE, TURN RIGHT TO PORT ELIZABETH, THROUGH JANSENVILLE, SOMERSET EAST, ADELAIDE, FORT BEAUFORT, MADALA, ALICE, KING WILLIAMS TOWN TO EAST LONDON AND RETURN ALONG THE SAME ROUTE. C38 KHAYELITSHA - OUEENSTOWN _____ FROM THE TAXI RANK AT THE TREK GARAGE IN LANSDOWNE ROAD KHAYELITSHA, LEFT INTO MEW WAY, LEFT ONTO R300, ONTO N1, ALONG N1 TO BEAUFORT WEST, INTO DONKIN STREET, RIGHT INTO VOORTREKKER STREET, INTO R61, ALONG R61 TO ABERDEEN, LEFT ONTO R57 TO GRAAFF REINET, THEN ALONG THE R61 TO QUEENSTOWN, RIGHT INTO ROBERTSON ROAD, RIGHT INTO CALDERWOOD STREET TO TAXI RANK IN CALDERWOOD STREET QUEENSTOWN AND RETURN ALONG THE SAME ROUTE. F55 KHAYELITSHA - KING WILLIAMSTOWN

_____ FROM TAXI RANK AT THE TREK GARAGE IN KHAYELITSHA, INTO LANSDOWNE ROAD, LEFT INTO MEW WAY, RIGHT ONTO N2, ALONG N2 TO KING WILLIAMSTOWN AND RETURN ALONG THE SAME ROUTE. L79 KHAYELITSHA - LADY FRERE ------FROM TAXI RANK AT THE TREK GARAGE IN LANSDOWNE ROAD KHAYELITSHA, LEFT TNTO MEW WAY, LEFT ONTO R300, ONTO N1 ALONG N1 TO BEAUFORT WEST INTO DONKIN STREET, RIGHT INTO VOORTREKKER STREET, INTO R61, ALONG R61 TO ABERDEEN, LEFT ONTO R57 TO GRAAF REINET, THEN ALONG THE R61 TO QUEENSTOWN, STRAIGHT TO LADY FRERE AND RETURN THE SAME ROUTE. E9 KHAYELITSHA - EAST LONDON _____ FROM TAXI RANK AT THE TREK GARAGE IN KHAYELITSHA, INTO LANSDOWNE ROAD, LEFT INTO MEW WAY, RIGHT ONTO N2, ALONG N2 TO KING WILLIAMSTOWN, ALONG N2 TO THE AMALINDA OFF-RAMP IN EAST LONDON, PROCEED ALONG THE OFF-RAMP TO THE STOP STREET, TURN RIGHT INTO VOORTREKKER ROAD AND PROCEED ALONG VOORTREKKER ROAD WHICH BECOMES AMALINDA MAIN ROAD TO THE FRERE HOSPITAL, TURN RIGHT INTO LENNOX ROAD AND PROCEED TO THE 4 WAY STOP AT THE ORIENTAL PLAZA, PROCEED ALONG MILNER ROAD TO THE STOP STREET, TURN RIGHT INTO ST. JOHN'S ROAD TO THE ROBOT, THEN TURN LEFT INTO NORTH WEST EXPRESS WAY, PROCEED ALONG NORTH WEST EXPRESS WAY WHICH BECOMES BUFFALO STREET, TURN INTO EAST LONDON TAXI CITY RANK AND RETURN. E98 KHAYELITSHA - UMTATA _____ FROM THE TAXI RANK AT THE TREK GARAGE IN LANSDOWNE ROAD KHAYELITSHA, LEFT INTO MEW WAY, LEFT ONTO R300, ONTO N1, ALONG N1 TO BEAUFORT WEST, INTO DONKIN STREET, RIGHT INTO VOORTREKKER STREET, INTO R61, ALONG R61 TO ABERDEEN, LEFT ONTO R57 TO GRAAFF REINET, THEN ALONG THE R61 TO QUEENSTOWN, RIGHT INTO ROBERTSON ROAD, RIGHT INTO CALDERWOOD STREET TO TAXI RANK IN CALDERWOOD STREET QUEENSTOWN, INTO R61 TO TAXI RANK IN UMTATA AND RETURN ALONG THE SAME ROUTE. 060 KHAYELITSHA - MDANTSANE -------FROM KHAYELITSHA LEFT INTO MEW WAY, LEFT ONTO R300, RIGHT ONTO N1 ALONG N1 TO BEAUFORT WEST RIGHT ONTO R61 TO ABERDEEN, RIGHT ONTO R63 TO KEISKAMMAHOEK, PROCEED ALONG R352 TO TANDALA, LEFT ONTO N2 TO KING WILLIAMS TOWN, RIGHT INTO WELLINGTON STREET TO TAXI RANK IN KING WILLIAMS TOWN, MDANTSANE AND RETURN THE SAME ROUTE. 061 KHAYELITSHA - MDANTSANE _____ FROM KHAYELITSHA LEFT INTO MEW WAY, RIGHT ONTO N2, PAST SOMERSET WEST, GRABOUW, CALEDON, SWELLENDAM, RIVERSDALE, GEORGE, KNYSNA, HUMANSDORP, PORT ELIZABETH, GRAHAMSTOWN TO FISH RIVER NEAR PEDDIE AND RAY TO KING WILLIAMS TOWN MDANTSANE AND RETURN THE SAME ROUTE. E97 KHAYELITSHA - MDANTSANE -------

FROM TAXI RANK AT THE TREK GARAGE IN KHAYELITSHA, INTO LANSDOWNE ROAD, LEFT INTO MEW WAY, RIGHT ONTO N2, ALONG N2 TO PORT ELIZABETH, INTO R72, ALONG R72 TO TAXI RANK IN MDANTSANE AND RETURN ALONG THE SAME ROUTE SUBJECT TO THE CONDITION THAT ON THE FORWARD JOURNEY NO PASSENGERS ARE PICKED -UP AFTER LEAVING KHAYELITSHA AND ON THE RETURN JOURNEY NO PASSENGERS ARE DROPPED-OFF BEFORE REACHING KHAYELITSHA. M51 KHAYELITSHA - MATATIELE _____ FROM TAXI RANK AT THE TREK GARAGE IN LANSDOWNE ROAD KHAYELITSHA, LEFT INTO MEW-WAY, LEFT ONTO R300, ONTO N1 ALONG N1 TO BEAUFORT WEST, INTO DONKIN STREET, RIGHT INTO VOORTREKKER STREET, INTO R61 TO ABERDEEN, LEFT ONTO R57 TO GRAAF REINET, LEFT ONTO N10 TO MIDDELBURG, LEFT ONTO R58 TO STEYNSBURG, MOLTENO, DORDRECHT, ELLIOT, INDWE, MACLAER, MOUNT FLETCHER STRAIGHT TO MATATIELE AND RETURN THE SAME ROUTE. E20 KHAYELITSHA - TSOLO _____ FROM TAXI RANK AT THE TREK GARAGE KHAYELITSHA, INTO LANSDOWNE ROAD, LEFT INTO MEW WAY, LEFT ONTO N2, ALONG N2, LEFT ONTO R300 TOWARDS N1, ONTO N1, ALONG N1 TO RICHMOND, RIGHT ONTO R398, ALONG R398 TO MIDDELBURG, ONTO R56, ALONG R56 TO INDWE, RIGHT ONTO R396, ALONG R396 TO TAXI RANK AT TSOLO AND RETURN ALONG THE SAME ROUTE. F61 KHAYELITSHA - TELLE BRIDGE _____ FROM TAXI RANK AT TREK GARAGE IN LANSDOWNE ROAD KHAYELITSHA, LEFT INTO MEW WAY, LEFT ONTO N2, ALONG N2 TO R300, ONTO R300 TO N1, ONTO N1 TO COLESBERG, RIGHT ONTO R58 TO LADY GREY, RIGHT ONTO R393 TO STERKSPRUIT ONTO PALMIET ΑТ TELLE BRIDGE AND RETURN ALONG THE SAME ROUTE. KHAYELITSHA - EAST LONDON _____ FROM KHAYELITSHA, LEFT ONTO R300, ONTO N1, ALONG N1, TO BEAUFORT WEST, RIGHT INTO R61 TOWARDS GRAAF REINET, PEASTON, THROUGH JANSENVILLE, SOMERSET, BISHO, MDANTSANE, EAST LONDON AND RETURN THE SAME ROUTE. KHAYELITSHA - JOHNANNESBURG _____ FROM KHAYELITSHA INTO MEW WAY, RIGHT INTO N2 LEFT TO R300 ONTO N1 ALONG Ν1 TO LAINGSBURG, BEAUFORT WEST STRAIGHT INTO N1, THREE SISTER, TURN LEFT N12 VICTORIA WEST BRITSTOWN, HOPE TOWN, BLOEMHOF, KIMBERLEY, WARRENTON, HOPSTAD, VENTERSDORP, POTCHEFSTROOM, JOHANNESBURG AND RETURN. OP.8246288. (2) MANTYI MSOKOLO WILLIAM MW ID NO 5311125328084. (3) DISTRICT: CAPE TOWN. POSTAL ADDRESS: 64 HLANKOMO STREET, ELITHA PARK, KHAYELITSHA, 7784 C/O CODETA - KHAYELITSHA CODETA KUWAIT RANK; SOLOMON, TSHUKU AVE; TRUST FUND OFFICE, SITE C; KHAYELITSHA, 7784. (4) ADDITIONAL AUTHORITY, PERMIT NO. 1789111/0 FROM MANTYI MSOKOLO WILLIAM MW (21 X PASSENGERS, DISTRICT: CAPE TOWN). (5) 1 X 21 PASSENGERS. (6) THE CONVEYANCE OF TAXI PASSENGERS. (7) AUTHORITY: Permit No. 1789111/0 607 KHAYELITSHA - CAPE TOWN

114 No. 35418

***** FROM TAXI RANK AT SITE C, KHAYELITSHA, RIGHT INTO HOZA STREET, LEFT INTO LANSDOWNE ROAD TOWARDS MEW WAY, LEFT AT TRAFFIC SIGNAL AT MEW WAY, LEFT ONTO N2, PROCEED ALONG N2 WHICH BECOMES SETTLERS WAY, ALONG SETTLERS WAY, INTO EASTERN BOULEVARD, LEFT INTO OSWALD PIROW STREET, RIGHT INTO TOP DECK CAPE TOWN RAILWAY STATION CAPE TOWN AND RETURN ALONG THE SAME ROUTE SUBJECT TO THE CONDITION THAT ON THE FORWARD JOURNEY NO PASSENGERS ARE PICKED-UP OR SET DOWN AFTER THE VEHICLE HAS LEFT KHAYELITSHA AND ONLY DROPPED-OFF AT TOP DECK CAPE TOWN RAILWAY STATION AND ON THE RETURN JOURNEY NO PASSENGERS BE PICKED-UP AFTER LEAVING TOP DECK CAPE TOWN RAILWAY STATION AND ONLY DROPPED-OFF AFTER REACHING KHAYELITSHA. D27 KHAYELITSHA - SEA POINT _____ FROM TAXI RANK AT SITE C KHAYELITSHA, LEFT INTO LANSDOWNE ROAD, LEFT INTO MEW WAY, LEFT ONTO N2, PROCEED ALONG N2 WHICH BECOMES SETTLERS WAY, ALONG SETTLERS WAY, INTO EASTERN BOULEVARD, INTO TABLE BAY BOULEVARD, INTO BUITENGRACHT STREET, RIGHT INTO SOMERSET ROAD, ALONG MAIN ROAD, INTO REGENT STREET SEA POINT AND RETURN AS FOLLOWS: INTO REGENT STREET, INTO MAIN ROAD. INTO SOMERSET ROAD, LEFT INTO BUITENGRACHT STREET, RIGHT INTO HANS STRIJDOM AVE, LEFT INTO HEERENGRACHT ROAD, RIGHT INTO HERTZOG BOULEVARD, RIGHT INTO OSWALD PIROW STREET, RIGHT INTO TOP DECK CAPE TOWN RAILWAY STATION CAPE TOWN, LEFT INTO OSWALD PIROW STREET, RIGHT INTO EASTERN BOULEVARD, INTO SETTLERS WAY, INTO MEW WAY, INTO LANSDOWNE ROAD TO TAXI RANK AT SITE C KHAYELITSHA SUBJECT TO THE FOLLOWING CONDITION: 1) THAT PASSENGERS ARE NOT PICKED UP IN SEA POINT, 2) SUBJECT TO THE CONDITION THAT PASSENGERS ARE ONLY PICKED UP AT TOP DECK CAPE TOWN RAILWAY STATION ON THE RETURN JOURNEY AND 3) SUBJECT TO THE CONDITION THAT NO PASSENGERS ARE SET DOWN OR PICKED-UP ON WESTERN BOULEVARD. E79 KUWAIT - HARARE _____ FROM TAXI RANK IN SITE C KUWAIT, LEFT INTO SOLOMON TSHUKU STREET, LEFT TNTO MAPHONGWANA AVE, RIGHT INTO LANSDOWNE ROAD, INTO LUZUKO AND DRIFTSAND, TNTO OLD FAURE ROAD, BACK INTO LANSDOWNE ROAD, RIGHT INTO MEW WAY, LEFT INTO PAMA ROAD, RIGHT INTO KUSANA ROAD, RIGHT INTO MAKABENI ROAD, LEFT INTO SPINE ROAD, LEFT INTO NTLAZANE ROAD, RIGHT INTO STEVE BIKO ROAD, LEFT TNTO BUKWAYO ROAD, RIGHT INTO NCUMO ROAD, RIGHT INTO FUNZA STREET, INTO KUYASA, INTO WALTER SISULU ROAD, INTO MAKAYA OSCAR MPETHA, INTO TAMBO ROAD, INTO BATANDWA NDONDO ROAD TO HARARE AND RETURN ALONG THE SAME ROUTE. E80 KUWAIT - MAKAZA ***** FROM TAXI RANK IN SITE C KUWAIT, LEFT INTO SOLOMON TSHUKU STREET, LEFT TNTO

MAPHONGWANA AVE, RIGHT INTO LANSDOWNE ROAD, INTO LUZUKO AND DRIFTSAND, TNTO OLD FAURE ROAD, BACK INTO LANSDOWNE ROAD, RIGHT INTO MEW WAY, LEFT INTO PAMA ROAD, RIGHT INTO KUSANA ROAD, RIGHT INTO MAKABENI ROAD, LEFT INTO SPINE ROAD, INTO LWANDLE DRIVE, INTO ALBERTINA SISULU, INTO MONGEZI ROAD, INTO LAWULO, RIGHT INTO LANSDOWNE ROAD, INTO TUTUAVE, RIGHT INTO LINDELA ROAD TO MAKAZA AND RETURN ALONG THE SAME ROUTE. E81 KUWAIT - MACASSAR FROM TAXI RANK IN SITE C KUWAIT, RIGHT INTO SOLOMON TSHUKU STREET, LEFT INTO LANSDOWNE ROAD, RIGHT INTO MEW WAY, LEFT INTO PAMA ROAD, LEFT INTO BONGA DRIVE (M45), INTO SULANI DRIVE, INTO NYATHI AVE, INTO LANSDOWNE ROAD. RIGHT INTO FUKUTHA ROAD, INTO CEKECHA ROAD TO MACASSAR AND RETURN ALONG THE SAME ROUTE. E98 KHAYELITSHA - UMTATA ******************** FROM THE TAXI RANK AT THE TREK GARAGE IN LANSDOWNE ROAD KHAYELITSHA, LEFT INTO MEW WAY, LEFT ONTO R300, ONTO N1, ALONG N1 TO BEAUFORT WEST, INTO DONKIN STREET, RIGHT INTO VOORTREKKER STREET, INTO R61, ALONG R61 TO ABERDEEN, LEFT ONTO R57 TO GRAAFF REINET, THEN ALONG THE R61 TO QUEENSTOWN, RIGHT INTO ROBERTSON ROAD, RIGHT INTO CALDERWOOD STREET TO TAXI RANK IN CALDERWOOD STREET QUEENSTOWN, INTO R61 TO TAXI RANK IN UMTATA AND RETURN ALONG THE SAME ROUTE. 060 KHAYELITSHA - MDANTSANE ***** FROM KHAYELITSHA LEFT INTO MEW WAY, LEFT ONTO R300, RIGHT ONTO N1 ALONG N1 TO BEAUFORT WEST RIGHT ONTO R61 TO ABERDEEN, RIGHT ONTO R63 TO KEISKAMMAHOEK, PROCEED ALONG R352 TO TANDALA, LEFT ONTO N2 TO KING WILLIAMS TOWN, RIGHT INTO WELLINGTON STREET TO TAXI RANK IN KING WILLIAMS TOWN, MDANTSANE AND RETURN THE SAME ROUTE E20 KHAYELITSHA - TSOLO FROM TAXI RANK AT THE TREK GARAGE KHAYELITSHA, INTO LANSDOWNE ROAD, LEFT INTO MEW WAY, LEFT ONTO N2, ALONG N2, LEFT ONTO R300 TOWARDS N1, ONTO N1, ALONG N1 TO RICHMOND, RIGHT ONTO R398, ALONG R398 TO MIDDELBURG, ONTO R56, ALONG R56 TO INDWE, RIGHT ONTO R396, ALONG R396 TO TAXI RANK AT TSOLO AND RETURN ALONG THE SAME ROUTE. 062 KHAYELITSHA - UMTATA FROM KHAYELITSHA , LEFT ONTO R300 , ONTO N1 ALONG N1 TO BEAUFORT WEST ,RIGHT INTO R61 TOWARDS GRAAF REINET , PEARSTON , THROUGH JANSENVILLE, SOMERSET EAST, ADELAIDE , FORT BEAUFORT , MADALA , ALICE , KING WILLIAMS TOWN , BISHO , KOMGA ,BUTTERWORTH , IDUTYWA , UMTATA AND RETURN THE SAME ROUTE. 064 KHAYELITSHA - EAST LONDON FROM KHAYELITSHA, LEFT INTO MEW WAY, RIGHT ONTO N2, PAST SOMERSET WEST, GRABOUW, CALEDON, SWELLENDAM, RIVERSDALE, GEORGE, KNYSNA, HUMANSDORP, PORT ELIZABETH, GRAHAMSTOWN, FORT BEAUFORT, ALICE, KING WILLIAMS TOWN, MDANTSANE

TO EAST LONDON AND RETURN THE SAME ROUTE. 473 KHAYELITSHA - SEA POINT _____ FROM TAXI RANK AT SITE C KHAYELITSHA, LEFT INTO LANSDOWNE ROAD TOWARDS MEW WAY, LEFT AT TRAFFIC SIGNAL AT MEW WAY, LEFT ONTO N2, PROCEED ALONG N2 WHICH BECOMES SETTLERS WAY, ALONG SETTLERS WAY, EASTERN BOULEVARD, INTO TABLE BAY BOULEVARD, RIGHT INTO WESTERN BOULEVARD, ALONG WESTERN BOULEVARD, LEFT INTO ASHSTEAD ROAD, RIGHT INTO MAIN ROAD TO REGENT STREET, RIGHT INTO QUEENS ROAD SEA POINT AND RETURN AS FOLLOWS: INTO REGENT STREET, INTO MATN ROAD, ALONG MAIN ROAD WHICH BECOMES SOMERSET ROAD, LEFT INTO BUITENGRACHT STREET, RIGHT INTO HANS STRIJDOM AVE, LEFT INTO HEERENGRACHT, RIGHT INTO HERTZOG BOULEVARD, RIGHT INTO OSWALD PIROW STREET, RIGHT INTO TOP DECK CAPE TOWN RAILWAY STATION, LEFT INTO OSWALD PIROW STREET, RIGHT INTO EASTERN BOULEVARD SETTLERS WAY, N2, MEW WAY, LANSDOWNE ROAD TO SITE C KHAYELITSHA. SUBJECT TO THE FOLLOWING CONDITION: 1) THAT PASSENGERS ARE NOT PICKED UP ΤN SEA POINT, 2) SUBJECT TO THE CONDITION THAT PASSENGERS ARE ONLY PICKED UP AT TOP DECK CAPE TOWN RAILWAY STATION ON THE RETURN JOURNEY AND 3) SUBJECT TO THE CONDITION THAT NO PASSENGERS ARE SET DOWN OR PICKED-UP ON WESTERN BOULEVARD. ADDITIONAL AUTHORITY _____ L80 KHAYELITSHA - WILLOWVALE _____ FROM TAXI RANK AT THE TREK GARAGE IN LANSDOWNE ROAD KHAYELITSHA, LEFT INTO MEW WAY, LEFT ONTO R300, ONTO N1 ALONG N1 TO BEAUFORT WEST, INTO DONKIN STREET, RIGHT INTO VOORTREKKER STREET, INTO R61, ALONG R61 TO ABERDEEN, LEFT ONTO R57 TO GRAAFF REINET, THEN ALONG THE R61 TO QUEENSTOWN, COFIMVABA, TSOMO, NGQAMAKHWE, BUTTERWORTH, IDUTYWA STRAIGHT TO WILLOWVALE AND RETURN. 537 KHAYELITSHA - EAST LONDON _____ FROM THE TREK GARAGE IN LANSDOWNE ROAD KHAYELITSHA, LEFT INTO MEW WAY, LEFT ONTO N2, LEFT ONTO R300, ONTO N1, ALONG N1 UNTIL BEAUFORT WEST, RIGHT TNTO R61, ALONG R61 TOWARDS GRAAFF REINETTE, TURN RIGHT TO PORT ELIZABETH, THROUGH JANSENVILLE, SOMERSET EAST, ADELAIDE, FORT BEAUFORT, MADALA, ALICE, KING WILLIAMS TOWN TO EAST LONDON AND RETURN ALONG THE SAME ROUTE. C38 KHAYELITSHA - QUEENSTOWN _____ FROM THE TAXI RANK AT THE TREK GARAGE IN LANSDOWNE ROAD KHAYELITSHA, LEFT INTO MEW WAY, LEFT ONTO R300, ONTO N1, ALONG N1 TO BEAUFORT WEST, INTO DONKIN STREET, RIGHT INTO VOORTREKKER STREET, INTO R61, ALONG R61 TO ABERDEEN, LEFT ONTO R57 TO GRAAFF REINET, THEN ALONG THE R61 TO QUEENSTOWN, RIGHT INTO ROBERTSON ROAD, RIGHT INTO CALDERWOOD STREET TO TAXI RANK IN CALDERWOOD STREET QUEENSTOWN AND RETURN ALONG THE SAME ROUTE.

F55 KHAYELITSHA - KING WILLIAMSTOWN _____ FROM TAXI RANK AT THE TREK GARAGE IN KHAYELITSHA, INTO LANSDOWNE ROAD, LEFT INTO MEW WAY, RIGHT ONTO N2, ALONG N2 TO KING WILLIAMSTOWN AND RETURN ALONG THE SAME ROUTE. L79 KHAYELITSHA - LADY FRERE _____ FROM TAXI RANK AT THE TREK GARAGE IN LANSDOWNE ROAD KHAYELITSHA, LEFT INTO MEW WAY, LEFT ONTO R300, ONTO N1 ALONG N1 TO BEAUFORT WEST INTO DONKIN STREET, RIGHT INTO VOORTREKKER STREET, INTO R61, ALONG R61 TO ABERDEEN, LEFT ONTO R57 TO GRAAF REINET, THEN ALONG THE R61 TO QUEENSTOWN, STRAIGHT TO LADY FRERE AND RETURN THE SAME ROUTE. E9 KHAYELITSHA - EAST LONDON FROM TAXI RANK AT THE TREK GARAGE IN KHAYELITSHA, INTO LANSDOWNE ROAD, LEFT INTO MEW WAY, RIGHT ONTO N2, ALONG N2 TO KING WILLIAMSTOWN, ALONG N2 TO THE AMALINDA OFF-RAMP IN EAST LONDON, PROCEED ALONG THE OFF-RAMP TO THE STOP STREET, TURN RIGHT INTO VOORTREKKER ROAD AND PROCEED ALONG VOORTREKKER ROAD WHICH BECOMES AMALINDA MAIN ROAD TO THE FRERE HOSPITAL, TURN RIGHT INTO LENNOX ROAD AND PROCEED TO THE 4 WAY STOP AT THE ORIENTAL PLAZA, PROCEED ALONG MILNER ROAD TO THE STOP STREET, TURN RIGHT INTO ST. JOHN'S ROAD TO THE ROBOT, THEN TURN LEFT INTO NORTH WEST EXPRESS WAY, PROCEED ALONG NORTH WEST EXPRESS WAY WHICH BECOMES BUFFALO STREET, TURN INTO EAST LONDON TAXI CITY RANK AND RETURN. E98 KHAYELITSHA - UMTATA FROM THE TAXI RANK AT THE TREK GARAGE IN LANSDOWNE ROAD KHAYELITSHA, LEFT INTO MEW WAY, LEFT ONTO R300, ONTO N1, ALONG N1 TO BEAUFORT WEST, INTO DONKIN STREET, RIGHT INTO VOORTREKKER STREET, INTO R61, ALONG R61 TO ABERDEEN, LEFT ONTO R57 TO GRAAFF REINET, THEN ALONG THE R61 TO QUEENSTOWN, RIGHT INTO ROBERTSON ROAD, RIGHT INTO CALDERWOOD STREET TO TAXI RANK IN CALDERWOOD STREET QUEENSTOWN, INTO R61 TO TAXI RANK IN UMTATA AND RETURN ALONG THE SAME ROUTE. 060 KHAYELITSHA - MDANTSANE ------FROM KHAYELITSHA LEFT INTO MEW WAY, LEFT ONTO R300, RIGHT ONTO N1 ALONG Ν1 TO BEAUFORT WEST RIGHT ONTO R61 TO ABERDEEN, RIGHT ONTO R63 TO KEISKAMMAHOEK, PROCEED ALONG R352 TO TANDALA, LEFT ONTO N2 TO KING WILLIAMS TOWN, RIGHT INTO WELLINGTON STREET TO TAXI RANK IN KING WILLIAMS TOWN, MDANTSANE AND RETURN THE SAME ROUTE. 061 KHAYELITSHA - MDANTSANE _____ FROM KHAYELITSHA LEFT INTO MEW WAY, RIGHT ONTO N2, PAST SOMERSET WEST, GRABOUW, CALEDON, SWELLENDAM, RIVERSDALE, GEORGE, KNYSNA, HUMANSDORP, PORT ELIZABETH, GRAHAMSTOWN TO FISH RIVER NEAR PEDDIE AND RAY TO KING WILLIAMS TOWN MDANTSANE AND RETURN THE SAME ROUTE.

E97 KHAYELITSHA - MDANTSANE

FROM TAXI RANK AT THE TREK GARAGE IN KHAYELITSHA, INTO LANSDOWNE ROAD, LEFT INTO MEW WAY, RIGHT ONTO N2, ALONG N2 TO PORT ELIZABETH, INTO R72, ALONG R72 TO TAXI RANK IN MDANTSANE AND RETURN ALONG THE SAME ROUTE SUBJECT TO THE CONDITION THAT ON THE FORWARD JOURNEY NO PASSENGERS ARE PICKED -UP AFTER LEAVING KHAYELITSHA AND ON THE RETURN JOURNEY NO PASSENGERS ARE DROPPED-OFF BEFORE REACHING KHAYELITSHA. M51 KHAYELITSHA - MATATIELE _____ FROM TAXI RANK AT THE TREK GARAGE IN LANSDOWNE ROAD KHAYELITSHA, LEFT TNTO MEW-WAY, LEFT ONTO R300, ONTO N1 ALONG N1 TO BEAUFORT WEST, INTO DONKIN STREET, RIGHT INTO VOORTREKKER STREET, INTO R61 TO ABERDEEN, LEFT ONTO R57 TO GRAAF REINET, LEFT ONTO N10 TO MIDDELBURG, LEFT ONTO R58 TO STEYNSBURG, MOLTENO, DORDRECHT, ELLIOT, INDWE, MACLAER, MOUNT FLETCHER STRAIGHT TO MATATIELE AND RETURN THE SAME ROUTE. E20 KHAYELITSHA - TSOLO _____ FROM TAXI RANK AT THE TREK GARAGE KHAYELITSHA, INTO LANSDOWNE ROAD, LEFT INTO MEW WAY, LEFT ONTO N2, ALONG N2, LEFT ONTO R300 TOWARDS N1, ONTO N1, ALONG N1 TO RICHMOND, RIGHT ONTO R398, ALONG R398 TO MIDDELBURG, ONTO R56, ALONG R56 TO INDWE, RIGHT ONTO R396, ALONG R396 TO TAXI RANK AT TSOLO AND RETURN ALONG THE SAME ROUTE. F61 KHAYELITSHA - TELLE BRIDGE _____ FROM TAXI RANK AT TREK GARAGE IN LANSDOWNE ROAD KHAYELITSHA, LEFT INTO MEW WAY, LEFT ONTO N2, ALONG N2 TO R300, ONTO R300 TO N1, ONTO N1 TO COLESBERG, RIGHT ONTO R58 TO LADY GREY, RIGHT ONTO R393 TO STERKSPRUIT ONTO PALMIET ΑТ TELLE BRIDGE AND RETURN ALONG THE SAME ROUTE. KHAYELITSHA - EAST LONDON _____ FROM KHAYELITSHA, LEFT ONTO R300, ONTO N1, ALONG N1, TO BEAUFORT WEST, RIGHT INTO R61 TOWARDS GRAAF REINET, PEASTON, THROUGH JANSENVILLE, SOMERSET, BISHO, MDANTSANE, EAST LONDON AND RETURN THE SAME ROUTE. KHAYELITSHA - JOHNANNESBURG _____ FROM KHAYELITSHA INTO MEW WAY, RIGHT INTO N2 LEFT TO R300 ONTO N1 ALONG N1 TO LAINGSBURG, BEAUFORT WEST STRAIGHT INTO N1, THREE SISTER, TURN LEFT N12 VICTORIA WEST BRITSTOWN, HOPE TOWN, BLOEMHOF, KIMBERLEY, WARRENTON, HOPSTAD, VENTERSDORP, POTCHEFSTROOM, JOHANNESBURG AND RETURN. OP.8246289. (2) KUTTA ADVOCATE MZWAWUPHELI AM ID NO 6003065891085. (3) DISTRICT: WYNBERG. POSTAL ADDRESS: CC 49, NO 46 HLIKITHA STREET, TOWN TWO KHAYELITSHA, 7784 C/O CODETA - KHAYELITSHA CODETA KUWAIT RANK; SOLOMON, TSHUKU AVE; TRUST FUND OFFICE, SITE C; KHAYELITSHA, 7784. (4) ADDITIONAL AUTHORITY, PERMIT NO. 1790381/0 FROM KUTTA ADVOCATE MZWAWUPHELI AM (14 X PASSENGERS, DISTRICT: WYNBERG). (5) 1 X 14 PASSENGERS. (6) THE CONVEYANCE OF TAXI PASSENGERS. (7) AUTHORITY: Permit No. 1790381/0

473 KHAYELITSHA - SEA POINT ------FROM TAXI RANK AT SITE C KHAYELITSHA, LEFT INTO LANSDOWNE ROAD TOWARDS MEW WAY, LEFT AT TRAFFIC SIGNAL AT MEW WAY, LEFT ONTO N2, PROCEED ALONG N2 WHICH BECOMES SETTLERS WAY, ALONG SETTLERS WAY, EASTERN BOULEVARD, INTO TABLE BAY BOULEVARD, RIGHT INTO WESTERN BOULEVARD, ALONG WESTERN BOULEVARD, LEFT INTO ASHSTEAD ROAD, RIGHT INTO MAIN ROAD TO REGENT STREET, RIGHT INTO QUEENS ROAD SEA POINT AND RETURN AS FOLLOWS: INTO REGENT STREET, INTO MAIN ROAD, ALONG MAIN ROAD WHICH BECOMESSOMERSET ROAD, LEFT INTO BUITENGRACHT STREET, RIGHT INTO HANS STRIJDOM AVE, LEFT INTO HEERENGRACHT, RIGHT INTO HERTZOG BOULEVARD, RIGHT INTO OSWALD PIROW STREET, RIGHT INTO TOP DECK CAPE TOWN RAILWAY STATION LEFT INTO OSWALD PIROW STREET, RIGHT INTO EASTERN BOULEVARD, SETTLERS WAY, N2, MEW WAY, LANSDOWNE ROAD TO SITE C KHAYELITSHA.SUBJECT TO THE FOLLOWING CONDITION: 1) THAT PASSENGERS ARE NOT PICKED UP IN SEA POINT, 2) SUBJECT TΟ THE CONDITION THAT PASSENGERS ARE ONLY PICKED UP AT TOP DECK CAPE TOWN RAILWAY STATION ON THE RETURN JOURNEY AND 3) SUBJECT TO THE CONDITION THAT NOPASSENGERS ARE SET DOWN OR PICKED-UP ON WESTERN BOULEVARD D27 KHAYELITSHA - SEA POINT _____ FROM TAXI RANK AT SITE C KHAYELITSHA, LEFT INTO LANSDOWNE ROAD, LEFT INTO MEW WAY, LEFT ONTO N2, PROCEED ALONG N2 WHICH BECOMES SETTLERS WAY, ALONG SETTLERS WAY, INTO EASTERN BOULEVARD,, INTO TABLE BAY BOULEVARD INTO BUITENGRACHT STREET, RIGHT INTO SOMERSET ROAD, ALONG MAIN ROAD, INTO REGENT STREET SEA POINT AND RETURN AS FOLLOWS: INTO REGENT STREET, INTO MAIN ROAD, INTO SOMERSET ROAD, LEFT INTO BUITENGRACHT STREET, RIGHT INTO HANS STRIJDOM AVE, LEFT INTO HEERENGRACHT ROAD, RIGHT INTO HERTZOG BOULEVARD, RIGHT INTO OSWALD PIROW STREET, RIGHT INTO TOP DECK CAPE TOWN RAILWAY STATION CAPE TOWN, LEFT INTO OSWALD PIROW STREET, RIGHT INTO EASTERN BOULEVARD, INTO SETTLERS WAY, INTO MEW WAY, INTO LANSDOWNE ROAD TO TAXI RANK AT SITE C KHAYELITSHA SUBJECT TO THE FOLLOWING CONDITION: 1) THAT PASSENGERS ARE NOT PICKED UP IN SEA POINT, 2) SUBJECT TO THE CONDITION THAT PASSENGERS ARE ONLY PICKED UP AT TOP DECK CAPE TOWN RAILWAY STATION ON THE RETURN JOURNEY AND 3) SUBJECT TO THE CONDITION THAT NO PASSENGERS ARE SET DOWN OR PICKED-UP ON WESTERN BOULEVARD 607 KHAYELITSHA - CAPE TOWN ------FROM TAXI RANK AT SITE C, KHAYELITSHA, RIGHT INTO HOZA STREET, LEFT INTO LANSDOWNE ROAD TOWARDS MEW WAY, LEFT AT TRAFFIC SIGNAL AT MEW WAY, LEFT ONTO N2, PROCEED ALONG N2 WHICH BECOMES SETTLERS WAY, ALONG SETTLERS WAY, INTO EASTERN BOULEVARD, LEFT INTO OSWALD PIROW STREET, RIGHT INTO TOP DECK CAPE TOWN RAILWAY STATION CAPE TOWN AND RETURN ALONG THE SAME ROUTE

SUBJECT

TO THE CONDITION THAT ON THE FORWARD JOURNEY NO PASSENGERS ARE PICKED-UP OR SET DOWN AFTER THE VEHICLE HAS LEFT KHAYELITSHA AND ONLY DROPPED-OFF AT TOP DECK CAPE TOWN RAILWAY STATION AND ON THE RETURN JOURNEY NO PASSENGERS BE PICKED-UP AFTER LEAVING TOP DECK CAPE TOWN RAILWAY STATION AND ONLY DROPPED-OFF AFTER REACHING 536 KHAYELITSHA - UMTATA _____ FROM KHAYELITSHA TO UMTATA VIA PAARL, WORCESTER, TOUWSRIVER, LEEU GAMKA, BEAUFORT WEST, ABERDEEN, GRAAFF REINET, CRADOCK, TARKASTAD, QUEENSTOWN AND RETURN SUBJECT TO THE CONDITION THAT NO PERSONS MAY BE PICKED UP ON THE FORWARD JOURNEY AFTER LEAVING KHAYELITSHA AND ON THE RETURN JOURNEY NO PASSENGERS MAY BE PICKED UP AFTER LEAVING UMTATA AND NOT BE SET DOWN BEFORE REACHING KHAYELITSHA. ADDITIONAL AUTHORITY _____ L80 KHAYELITSHA - WILLOWVALE _____ FROM TAXI RANK AT THE TREK GARAGE IN LANSDOWNE ROAD KHAYELITSHA, LEFT INTO MEW WAY, LEFT ONTO R300, ONTO N1 ALONG N1 TO BEAUFORT WEST, INTO DONKIN STREET, RIGHT INTO VOORTREKKER STREET, INTO R61, ALONG R61 TO ABERDEEN, LEFT ONTO R57 TO GRAAFF REINET, THEN ALONG THE R61 TO QUEENSTOWN, COFIMVABA, TSOMO, NGQAMAKHWE, BUTTERWORTH, IDUTYWA STRAIGHT TO WILLOWVALE AND RETURN. 537 KHAYELITSHA - EAST LONDON _____ FROM THE TREK GARAGE IN LANSDOWNE ROAD KHAYELITSHA, LEFT INTO MEW WAY, LEFT ONTO N2, LEFT ONTO R300, ONTO N1, ALONG N1 UNTIL BEAUFORT WEST, RIGHT INTO R61, ALONG R61 TOWARDS GRAAFF REINETTE, TURN RIGHT TO PORT ELIZABETH, THROUGH JANSENVILLE, SOMERSET EAST, ADELAIDE, FORT BEAUFORT, MADALA, ALICE. KING WILLIAMS TOWN TO EAST LONDON AND RETURN ALONG THE SAME ROUTE. C38 KHAYELITSHA - QUEENSTOWN _____ FROM THE TAXI RANK AT THE TREK GARAGE IN LANSDOWNE ROAD KHAYELITSHA, LEFT INTO MEW WAY, LEFT ONTO R300, ONTO N1, ALONG N1 TO BEAUFORT WEST, INTO DONKIN STREET, RIGHT INTO VOORTREKKER STREET, INTO R61, ALONG R61 TO ABERDEEN, LEFT ONTO R57 TO GRAAFF REINET, THEN ALONG THE R61 TO QUEENSTOWN, RIGHT INTO ROBERTSON ROAD, RIGHT INTO CALDERWOOD STREET TO TAXI RANK IN CALDERWOOD STREET QUEENSTOWN AND RETURN ALONG THE SAME ROUTE. F55 KHAYELITSHA - KING WILLIAMSTOWN FROM TAXI RANK AT THE TREK GARAGE IN KHAYELITSHA, INTO LANSDOWNE ROAD, LEFT INTO MEW WAY, RIGHT ONTO N2, ALONG N2 TO KING WILLIAMSTOWN AND RETURN ALONG THE SAME ROUTE. L79 KHAYELITSHA - LADY FRERE _____

FROM TAXI RANK AT THE TREK GARAGE IN LANSDOWNE ROAD KHAYELITSHA, LEFT TNTO MEW WAY, LEFT ONTO R300, ONTO N1 ALONG N1 TO BEAUFORT WEST INTO DONKIN STREET, RIGHT INTO VOORTREKKER STREET, INTO R61, ALONG R61 TO ABERDEEN, LEFT ONTO R57 TO GRAAF REINET, THEN ALONG THE R61 TO QUEENSTOWN, STRAIGHT TO LADY FRERE AND RETURN THE SAME ROUTE. E9 KHAYELITSHA - EAST LONDON FROM TAXI RANK AT THE TREK GARAGE IN KHAYELITSHA, INTO LANSDOWNE ROAD, LEFT INTO MEW WAY, RIGHT ONTO N2, ALONG N2 TO KING WILLIAMSTOWN, ALONG N2 TO THE AMALINDA OFF-RAMP IN EAST LONDON, PROCEED ALONG THE OFF-RAMP TO THE STOP STREET, TURN RIGHT INTO VOORTREKKER ROAD AND PROCEED ALONG VOORTREKKER ROAD WHICH BECOMES AMALINDA MAIN ROAD TO THE FRERE HOSPITAL, TURN RIGHT INTO LENNOX ROAD AND PROCEED TO THE 4 WAY STOP AT THE ORIENTAL PLAZA, PROCEED ALONG MILNER ROAD TO THE STOP STREET, TURN RIGHT INTO ST. JOHN'S ROAD TO THE ROBOT, THEN TURN LEFT INTO NORTH WEST EXPRESS WAY, PROCEED ALONG NORTH WEST EXPRESS WAY WHICH BECOMES BUFFALO STREET, TURN INTO EAST LONDON TAXI CITY RANK AND RETURN. E98 KHAYELITSHA - UMTATA _____ FROM THE TAXI RANK AT THE TREK GARAGE IN LANSDOWNE ROAD KHAYELITSHA, LEFT INTO MEW WAY, LEFT ONTO R300, ONTO N1, ALONG N1 TO BEAUFORT WEST, INTO DONKIN STREET, RIGHT INTO VOORTREKKER STREET, INTO R61, ALONG R61 TO ABERDEEN, LEFT ONTO R57 TO GRAAFF REINET, THEN ALONG THE R61 TO QUEENSTOWN, RIGHT INTO ROBERTSON ROAD, RIGHT INTO CALDERWOOD STREET TO TAXI RANK IN CALDERWOOD STREET QUEENSTOWN, INTO R61 TO TAXI RANK IN UMTATA AND RETURN ALONG THE SAME ROUTE. 060 KHAYELITSHA - MDANTSANE -------FROM KHAYELITSHA LEFT INTO MEW WAY, LEFT ONTO R300, RIGHT ONTO N1 ALONG Ν1 TO BEAUFORT WEST RIGHT ONTO R61 TO ABERDEEN, RIGHT ONTO R63 TO KEISKAMMAHOEK, PROCEED ALONG R352 TO TANDALA, LEFT ONTO N2 TO KING WILLIAMS TOWN, RIGHT INTO WELLINGTON STREET TO TAXI RANK IN KING WILLIAMS TOWN, MDANTSANE AND RETURN THE SAME ROUTE. 061 KHAYELITSHA - MDANTSANE _____ FROM KHAYELITSHA LEFT INTO MEW WAY, RIGHT ONTO N2, PAST SOMERSET WEST, GRABOUW, CALEDON, SWELLENDAM, RIVERSDALE, GEORGE, KNYSNA, HUMANSDORP, PORT ELIZABETH, GRAHAMSTOWN TO FISH RIVER NEAR PEDDIE AND RAY TO KING WILLIAMS TOWN MDANTSANE AND RETURN THE SAME ROUTE. E97 KHAYELITSHA - MDANTSANE _____ FROM TAXI RANK AT THE TREK GARAGE IN KHAYELITSHA, INTO LANSDOWNE ROAD, LEFT INTO MEW WAY, RIGHT ONTO N2, ALONG N2 TO PORT ELIZABETH, INTO R72, ALONG R72 TO TAXI RANK IN MDANTSANE AND RETURN ALONG THE SAME ROUTE SUBJECT TO THE CONDITION THAT ON THE FORWARD JOURNEY NO PASSENGERS ARE PICKED -UP AFTER LEAVING KHAYELITSHA AND ON THE RETURN JOURNEY NO PASSENGERS ARE DROPPED-OFF BEFORE REACHING KHAYELITSHA. M51 KHAYELITSHA - MATATIELE

_____ FROM TAXI RANK AT THE TREK GARAGE IN LANSDOWNE ROAD KHAYELITSHA, LEFT TNTO MEW-WAY, LEFT ONTO R300, ONTO N1 ALONG N1 TO BEAUFORT WEST, INTO DONKIN STREET, RIGHT INTO VOORTREKKER STREET, INTO R61 TO ABERDEEN, LEFT ONTO R57 TO GRAAF REINET, LEFT ONTO N10 TO MIDDELBURG, LEFT ONTO R58 TO STEYNSBURG, MOLTENO, DORDRECHT, ELLIOT, INDWE, MACLAER, MOUNT FLETCHER STRAIGHT TO MATATIELE AND RETURN THE SAME ROUTE. E20 KHAYELITSHA - TSOLO FROM TAXI RANK AT THE TREK GARAGE KHAYELITSHA, INTO LANSDOWNE ROAD, LEFT INTO MEW WAY, LEFT ONTO N2, ALONG N2, LEFT ONTO R300 TOWARDS N1, ONTO N1, ALONG N1 TO RICHMOND, RIGHT ONTO R398, ALONG R398 TO MIDDELBURG, ONTO R56, ALONG R56 TO INDWE, RIGHT ONTO R396, ALONG R396 TO TAXI RANK AT TSOLO AND RETURN ALONG THE SAME ROUTE. F61 KHAYELITSHA - TELLE BRIDGE _____ FROM TAXI RANK AT TREK GARAGE IN LANSDOWNE ROAD KHAYELITSHA, LEFT INTO MEW WAY, LEFT ONTO N2, ALONG N2 TO R300, ONTO R300 TO N1, ONTO N1 TO COLESBERG, RIGHT ONTO R58 TO LADY GREY, RIGHT ONTO R393 TO STERKSPRUIT ONTO PALMIET AТ TELLE BRIDGE AND RETURN ALONG THE SAME ROUTE. KHAYELITSHA - EAST LONDON _____ FROM KHAYELITSHA, LEFT ONTO R300, ONTO N1, ALONG N1, TO BEAUFORT WEST, RIGHT INTO R61 TOWARDS GRAAF REINET, PEASTON, THROUGH JANSENVILLE, SOMERSET, BISHO, MDANTSANE, EAST LONDON AND RETURN THE SAME ROUTE. KHAYELITSHA - JOHNANNESBURG _____ FROM KHAYELITSHA INTO MEW WAY, RIGHT INTO N2 LEFT TO R300 ONTO N1 ALONG N1TO LAINGSBURG, BEAUFORT WEST STRAIGHT INTO N1, THREE SISTER, TURN LEFT N12 VICTORIA WEST BRITSTOWN, HOPE TOWN, BLOEMHOF, KIMBERLEY, WARRENTON, HOPSTAD, VENTERSDORP, POTCHEFSTROOM, JOHANNESBURG AND RETURN. OP.8246290. (2) NTSANGANI SEMI GEORGE SG ID NO 5203155736080. (3) DISTRICT: WYNBERG. POSTAL ADDRESS: L 535 SITE B, KHAYELITSHA, 7784 C/O CODETA - KHAYELITSHA CODETA KUWAIT RANK; SOLOMON, TSHUKU AVE; TRUST FUND OFFICE, SITE C; KHAYELITSHA, 7784. (4) ADDITIONAL AUTHORITY, PERMIT NO. 1527282/5 FROM NTSANGANI SEMI GEORGE SG (13 X PASSENGERS, DISTRICT: WYNBERG). (5) 1 X 13 PASSENGERS. (6) THE CONVEYANCE OF TAXI PASSENGERS. (7) AUTHORITY: Permit No. 1527282/5 473 - KHAYELITSHA - SEA POINT _____ FROM TAXI RANK AT SITE C KHAYELITSHA, LEFT INTO LANSDOWNE ROAD TOWARDS MEW WAY, LEFT AT TRAFFIC SIGNAL AT MEW WAY, LEFT ONTO N2, PROCEED ALONG N2 WHICH BECOMES SETTLERS WAY, ALONG SETTLERS WAY, EASTERN BOULEVARD, INTO TABLE BAY BOULEVARD, RIGHT INTO WESTERN BOULEVARD, ALONG WESTERN BOULEVARD, LEFT INTO ASHSTEAD ROAD, RIGHT INTO MAIN ROAD TO REGENT STREET, RIGHT INTO QUEENS ROAD SEA POINT AND RETURN

AS FOLLOWS: INTO REGENT STREET, INTO MAIN ROAD, ALONG MAIN ROAD WHICH BECOMES SOMERSET ROAD, LEFT INTO BUITENGRACHT STREET, RIGHT INTO HANS STRIJDOM AVE, LEFT INTO HEERENGRACHT, RIGHT INTO HERTZOG BOULEVARD, RIGHT INTO OSWALD PIROW STREET, RIGHT INTO TOP DECK CAPE TOWN RAILWAY STATION, LEFT INTO OSWALD PIROW STREET, RIGHT INTO EASTERN BOULEVARD, SETTLERS WAY, N2, MEW WAY, LANSDOWNE ROAD TO SITE C KHAYELITSHA SUBJECT TO THE CONDITION THAT PASSENGERS ARE NOT PICKED UP IN SEA POINT AND SUBJECT FURTHER TO THE CONDITION THAT PASSENGERS ARE ONLY PICKED UP AT TOP DECK CAPE TOWN RAILWAY STATION ON THE RETURN JOURNEY. 607 KHAYELITSHA - CAPE TOWN

FROM TAXI RANK AT SITE C, KHAYELITSHA, RIGHT INTO HOZA STREET, LEFT INTO LANSDOWNE ROAD TOWARDS MEW WAY, LEFT AT TRAFFIC SIGNAL AT MEW WAY, LEFT ONTO N2, PROCEED ALONG N2 WHICH BECOMES SETTLERS WAY, ALONG SETTLERS WAY, INTO EASTERN BOULEVARD, LEFT INTO OSWALD PIROW STREET, RIGHT INTO TOP DECK CAPE TOWN RAILWAY STATION CAPE TOWN AND RETURN ALONG THE SAME ROUTE.

D27 KHAYELITSHA - SEA POINT

FROM TAXI RANK AT SITE C KHAYELITSHA, LEFT INTO LANSDOWNE ROAD, LEFT INTO MEW WAY, LEFT ONTO N2, PROCEED ALONG N2 WHICH BECOMES SETTLERS WAY, ALONG SETTLERS WAY, INTO EASTERN BOULEVARD, INTO TABLE BAY BOULEVARD, INTO BUITENGRACHT STREET, RIGHT INTO SOMERSET ROAD, ALONG MAIN ROAD, INTO REGENT STREET SEA POINT AND RETURN AS FOLLOWS: INTO REGENT STREET, INTO MAIN ROAD, INTO SOMERSET ROAD, LEFT INTO BUITENGRACHT STREET, RIGHT INTO HANS STRIJDOM AVENUE, LEFT INTO HEERENGRACHT ROAD, RIGHT INTO HERTZOG BOULEVARD, RIGHT INTO OSWALD PIROW STREET, RIGHT INTO TOP DECK CAPE TOWN RAILWAY STATION CAPE TOWN, LEFT INTO OSWALD PIROW STREET, RIGHT INTO EASTERN BOULEVARD, INTO SETTLERS WAY, INTO MEW WAY, INTO LANSDOWNE ROAD TO TAXI RANK AT SITE C KHAYELITSHA SUBJECT TO THE FOLLOWING CONDITIONS: 1) THAT PASSENGERS ARE NOT PICKED UP IN SEA POINT, 2) SUBJECT TO THE CONDITION THAT PASSENGERS ARE ONLY PICKED UP AT TOP DECK CAPE TOWN RAILWAY STATION ON THE RETURN JOURNEY AND 3) SUBJECT TO THE CONDITION THAT NO PASSENGERS ARE SET DOWN OR PICKED-UP ON WESTERN BOULEVARD.

ADDITIONAL AUTHORITY

L80 KHAYELITSHA - WILLOWVALE

FROM TAXI RANK AT THE TREK GARAGE IN LANSDOWNE ROAD KHAYELITSHA, LEFT INTO MEW WAY, LEFT ONTO R300, ONTO N1 ALONG N1 TO BEAUFORT WEST, INTO DONKIN STREET, RIGHT INTO VOORTREKKER STREET, INTO R61, ALONG R61 TO ABERDEEN, LEFT ONTO R57 TO GRAAFF REINET, THEN ALONG THE R61 TO QUEENSTOWN, COFIMVABA, TSOMO, NGQAMAKHWE, BUTTERWORTH, IDUTYWA STRAIGHT TO WILLOWVALE AND RETURN. 537 KHAYELITSHA - EAST LONDON ------FROM THE TREK GARAGE IN LANSDOWNE ROAD KHAYELITSHA, LEFT INTO MEW WAY,

LEFT

ONTO N2, LEFT ONTO R300, ONTO N1, ALONG N1 UNTIL BEAUFORT WEST, RIGHT TNTO R61, ALONG R61 TOWARDS GRAAFF REINETTE, TURN RIGHT TO PORT ELIZABETH, THROUGH JANSENVILLE, SOMERSET EAST, ADELAIDE, FORT BEAUFORT, MADALA, ALICE. KING WILLIAMS TOWN TO EAST LONDON AND RETURN ALONG THE SAME ROUTE. C38 KHAYELITSHA - OUEENSTOWN _____ FROM THE TAXI RANK AT THE TREK GARAGE IN LANSDOWNE ROAD KHAYELITSHA, LEFT INTO MEW WAY, LEFT ONTO R300, ONTO N1, ALONG N1 TO BEAUFORT WEST, INTO DONKIN STREET, RIGHT INTO VOORTREKKER STREET, INTO R61, ALONG R61 TO ABERDEEN, LEFT ONTO R57 TO GRAAFF REINET, THEN ALONG THE R61 TO QUEENSTOWN, RIGHT INTO ROBERTSON ROAD, RIGHT INTO CALDERWOOD STREET TO TAXI RANK IN CALDERWOOD STREET QUEENSTOWN AND RETURN ALONG THE SAME ROUTE. F55 KHAYELITSHA - KING WILLIAMSTOWN _____ FROM TAXI RANK AT THE TREK GARAGE IN KHAYELITSHA, INTO LANSDOWNE ROAD, LEFT INTO MEW WAY, RIGHT ONTO N2, ALONG N2 TO KING WILLIAMSTOWN AND RETURN ALONG THE SAME ROUTE. L79 KHAYELITSHA - LADY FRERE FROM TAXI RANK AT THE TREK GARAGE IN LANSDOWNE ROAD KHAYELITSHA, LEFT INTO MEW WAY, LEFT ONTO R300, ONTO N1 ALONG N1 TO BEAUFORT WEST INTO DONKIN STREET, RIGHT INTO VOORTREKKER STREET, INTO R61, ALONG R61 TO ABERDEEN, LEFT ONTO R57 TO GRAAF REINET, THEN ALONG THE R61 TO QUEENSTOWN, STRAIGHT TO LADY FRERE AND RETURN THE SAME ROUTE. E9 KHAYELITSHA - EAST LONDON _____ FROM TAXI RANK AT THE TREK GARAGE IN KHAYELITSHA, INTO LANSDOWNE ROAD, LEFTINTO MEW WAY, RIGHT ONTO N2, ALONG N2 TO KING WILLIAMSTOWN, ALONG N2 TO THE AMALINDA OFF-RAMP IN EAST LONDON, PROCEED ALONG THE OFF-RAMP TO THE STOP STREET, TURN RIGHT INTO VOORTREKKER ROAD AND PROCEED ALONG VOORTREKKER ROAD WHICH BECOMES AMALINDA MAIN ROAD TO THE FRERE HOSPITAL, TURN RIGHT INTO LENNOX ROAD AND PROCEED TO THE 4 WAY STOP AT THE ORIENTAL PLAZA, PROCEED ALONG MILNER ROAD TO THE STOP STREET, TURN RIGHT INTO ST. JOHN'S ROAD TO THE ROBOT, THEN TURN LEFT INTO NORTH WEST EXPRESS WAY, PROCEED ALONG NORTH WEST EXPRESS WAY WHICH BECOMES BUFFALO STREET, TURN INTO EAST LONDON TAXI CITY RANK AND RETURN. E98 KHAYELITSHA - UMTATA _____ FROM THE TAXI RANK AT THE TREK GARAGE IN LANSDOWNE ROAD KHAYELITSHA, LEFT INTO MEW WAY, LEFT ONTO R300, ONTO N1, ALONG N1 TO BEAUFORT WEST, INTO DONKIN STREET, RIGHT INTO VOORTREKKER STREET, INTO R61, ALONG R61 TO ABERDEEN, LEFT ONTO R57 TO GRAAFF REINET, THEN ALONG THE R61 TO OUEENSTOWN, RIGHT INTO ROBERTSON ROAD, RIGHT INTO CALDERWOOD STREET TO TAXI RANK IN CALDERWOOD STREET QUEENSTOWN, INTO R61 TO TAXI RANK IN UMTATA AND RETURN ALONG THE SAME ROUTE. 060 KHAYELITSHA - MDANTSANE

FROM KHAYELITSHA LEFT INTO MEW WAY, LEFT ONTO R300, RIGHT ONTO N1 ALONG Ν1 TO BEAUFORT WEST RIGHT ONTO R61 TO ABERDEEN, RIGHT ONTO R63 TO KEISKAMMAHOEK, PROCEED ALONG R352 TO TANDALA, LEFT ONTO N2 TO KING WILLIAMS TOWN, RIGHT INTO WELLINGTON STREET TO TAXI RANK IN KING WILLIAMS TOWN, MDANTSANE AND RETURN THE SAME ROUTE. 061 KHAYELITSHA - MDANTSANE _____ FROM KHAYELITSHA LEFT INTO MEW WAY, RIGHT ONTO N2, PAST SOMERSET WEST, GRABOUW, CALEDON, SWELLENDAM, RIVERSDALE, GEORGE, KNYSNA, HUMANSDORP, PORT ELIZABETH, GRAHAMSTOWN TO FISH RIVER NEAR PEDDIE AND RAY TO KING WILLIAMS TOWN MDANTSANE AND RETURN THE SAME ROUTE. E97 KHAYELITSHA - MDANTSANE ------FROM TAXI RANK AT THE TREK GARAGE IN KHAYELITSHA, INTO LANSDOWNE ROAD, LEFT INTO MEW WAY, RIGHT ONTO N2, ALONG N2 TO PORT ELIZABETH, INTO R72, ALONG R72 TO TAXI RANK IN MDANTSANE AND RETURN ALONG THE SAME ROUTE SUBJECT TO THE CONDITION THAT ON THE FORWARD JOURNEY NO PASSENGERS ARE PICKED -UP AFTER LEAVING KHAYELITSHA AND ON THE RETURN JOURNEY NO PASSENGERS ARE DROPPED-OFF BEFORE REACHING KHAYELITSHA. M51 KHAYELITSHA - MATATIELE _____ FROM TAXI RANK AT THE TREK GARAGE IN LANSDOWNE ROAD KHAYELITSHA, LEFT INTO MEW-WAY, LEFT ONTO R300, ONTO N1 ALONG N1 TO BEAUFORT WEST, INTO DONKIN STREET, RIGHT INTO VOORTREKKER STREET, INTO R61 TO ABERDEEN, LEFT ONTO R57 TO GRAAF REINET, LEFT ONTO N10 TO MIDDELBURG, LEFT ONTO R58 TO STEYNSBURG, MOLTENO, DORDRECHT, ELLIOT, INDWE, MACLAER, MOUNT FLETCHER STRAIGHT TO MATATIELE AND RETURN THE SAME ROUTE. E20 KHAYELITSHA - TSOLO _____ FROM TAXI RANK AT THE TREK GARAGE KHAYELITSHA, INTO LANSDOWNE ROAD, LEFT INTO MEW WAY, LEFT ONTO N2, ALONG N2, LEFT ONTO R300 TOWARDS N1, ONTO N1, ALONG N1 TO RICHMOND, RIGHT ONTO R398, ALONG R398 TO MIDDELBURG, ONTO R56, ALONG R56 TO INDWE, RIGHT ONTO R396, ALONG R396 TO TAXI RANK AT TSOLO AND RETURN ALONG THE SAME ROUTE. F61 KHAYELITSHA - TELLE BRIDGE FROM TAXI RANK AT TREK GARAGE IN LANSDOWNE ROAD KHAYELITSHA, LEFT INTO MEW WAY, LEFT ONTO N2, ALONG N2 TO R300, ONTO R300 TO N1, ONTO N1 TO COLESBERG, RIGHT ONTO R58 TO LADY GREY, RIGHT ONTO R393 TO STERKSPRUIT ONTO PALMIET AΤ TELLE BRIDGE AND RETURN ALONG THE SAME ROUTE. KHAYELITSHA - EAST LONDON _____ FROM KHAYELITSHA, LEFT ONTO R300, ONTO N1, ALONG N1, TO BEAUFORT WEST, RIGHT INTO R61 TOWARDS GRAAF REINET, PEASTON, THROUGH JANSENVILLE, SOMERSET, BISHO, MDANTSANE, EAST LONDON AND RETURN THE SAME ROUTE. KHAYELITSHA - JOHNANNESBURG

FROM KHAYELITSHA INTO MEW WAY, RIGHT INTO N2 LEFT TO R300 ONTO N1 ALONG Ν1 TO LAINGSBURG, BEAUFORT WEST STRAIGHT INTO N1, THREE SISTER, TURN LEFT N12 VICTORIA WEST BRITSTOWN, HOPE TOWN, BLOEMHOF, KIMBERLEY, WARRENTON, HOPSTAD, VENTERSDORP, POTCHEFSTROOM, JOHANNESBURG AND RETURN. OP.8246291. (2) HANJANA JOSEPH BONGANI JB ID NO 6408086009080. (3) DISTRICT: WYNBERG. POSTAL ADDRESS: 55790 MVUNDLA STR, KUYASA, KHAYELISHA, 7784 C/O CODETA - KHAYELITSHA CODETA KUWAIT RANK; SOLOMON, TSHUKU AVE; TRUST FUND OFFICE, SITE C; KHAYELITSHA, 7784. (4) ADDITIONAL AUTHORITY, PERMIT NO. 1748389/2 FROM HANJANA JOSEPH BONGANI JB (14 X PASSENGERS, DISTRICT: WYNBERG). (5) 1 X 14 PASSENGERS. (6) THE CONVEYANCE OF TAXI PASSENGERS. (7) AUTHORITY: Permit No. 1748389/2 473 KHAYELITSHA-SEA POINT _____ FROM TAXI RANK AT SITE C KHAYELITSHA, LEFT INTO LANSDOWNE ROAD TOWARDS MEW WAY, LEFT AT TRAFFIC SIGNAL AT MEW WAY, LEFT ONTO N2, PROCEED ALONG N2 WHICH BECOMES SETTLERS WAY, ALONG SETTLERS WAY, EASTERN BOULEVARD, INTO TABLE BAY BOULEVARD, RIGHT INTO WESTERN BOULEVARD, ALONG WESTERN BOULEVARD, LEFT INTO ASHTEAD ROAD, RIGHT INTO MAIN ROAD TO REGENT STREET, RIGHT INTO QUEENS ROAD SEA POINT AND RETURN AS FOLLOWS: INTO REGENT STREET, INTO MAIN ROAD, ALONG MAIN ROAD WHICH BECOMES SOMERSET ROAD, LEFT INTO BUITENGRACHT STREET, RIGHT INTO HANS STRIJDOM AVE, LEFT INTO HEERENGRACHT, RIGHT INTO HERTZOG BOULEVARD, RIGHT INTO OSWALD PIROW STREET, RIGHT INTO TOP DECK CAPE TOWN RAILWAY STATION, LEFT INTO OSWALD PIROW STREET, RIGHT INTO EASTERN BOULEVARD, SETTLERS WAY, N2, MEW WAY, LANSDOWNE ROAD TO SITE C, KHAYELITSHA SUBJECT TO THE CONDITION THAT PASSENGERS ARE NOT PICKED UP IN THE SEA POINT AND SUBJECT FURTHER TO THE CONDITION THAT PASSENGERS ARE ONLY PICKED UP ΑТ TOP DECK CAPE TOWN RAILWAY STATION ON THE RETURN JOURNEY. 607 KHAYELITSHA-CAPE TOWN _____ FROM TAXI RANK AT SITE C KHAYELITSHA, RIGHT INTO HOZA STREET, LEFT INTO LANSDOWNE ROAD TOWARDS MEW WAY, LEFT AT TRAFFIC SIGNAL AT MEW WAY, LEFT ONTO N2, PROCEED ALONG N2 WHICH BECOMES SETTLERS WAY, ALONG SETTLERS WAY, INTO EASTERN BOULEVARD, LEFT INTO OSWALD PIROW STREET, RIGHT INTO OP DECK CAPE TOWN RAILWAY STATION CAPE TOWN AND RETURN ALONG THE SAME ROUTE. D27 KHAYELITSHA-SEA POINT _____ FROM TAXI RANK AT SITE C KHAYELITSHA, LEFT INTO LANSDOWNE ROAD, LEFT INTO MEW WAY, LEFT ONTO N2 WHICH BECOMES SETTLERS WAY, ALONG SETTLERS WAY, INTO EASTERN BOULEVARD, INTO TABLE BAY BOULEVARD, INTO BUITENGRACHT STREET, RIGHT INTO SOMERSET ROAD, ALONG MAIN ROAD, INTO REGENT STREET SEA POINT AND RETURN AS FOLLOWS: INTO REGENT STREET, INTO MAIN ROAD, INTO SOMERSET ROAD, LEFT INTO BUITENGRACHT STREET, RIGHT INTO HERTZOG BOULEVARD, RIGHT INTO OSWALD PIROW STREET, RIGHT INTO TOP DECK CAPE TOWN RAILWAY STATION, CAPE TOWN, LEFT INTO OSWALD PIROW STREET, RIGHT INTO EASTERN BOULEVARD, INTO

SETTLERS WAY, MEW WAY, INTO LANSDOWNE ROAD TO TAXI RANK AT SITE C, KHAYELITSHA SUBJECT TO THE FOLLOWING CONDITIONS: (1) THAT PASSENGERS ARE NOT PICKED UP IN SEA POINT, (2) SUBJECT TO THE CONDITION THAT PASSENGERS ARE ONLY PICKED UP AT TOP DECK CAPE TOWN ON THE RETURN JOURNEY. (3) SUBJECT TO THE CONDITION THAT NO PASSENGERS ARE SET DOWN OR PICKED UP ON WESTERN BOULEVARD. E 79:KUWAIT-HARARE _____ FROM SITE C KUWAIT RANK LEFT INTO SOLOMON TSHUKU LEFT INTO MAPHONGWANA AVENUE RIGHT INTO LANSDOWNE ROAD VIA LUZUKO AND DRIFTSAND OLD FAURE ROAD BACK INTO LANSDOWNE ROAD RIGHT INTO SPINE ROAD LEFT INTO NTLAZANE ROAD RIGHT INTO STEVE BIKO ROAD LEFT INTO BUKWAYO ROAD RIGHT INTO NCUMO ROAD RIGHT INTO FUNZA STREET VIA KUYASA INTO WALTER SISULU ROAD VIA MAKAYA OSCAR MPETHA INTO TAMBO ROAD INTO BATANDWA NDONDO ROAD TO HARARE AND RETURN VIA THE SAME ROUTE. E 80:KUWAIT-MAKAYA _____ FROM SITE C KUWAIT RANK LEFT INTO SOLOMO TSHUKU LEFT INTO MAPHONGWANA AVENUE RIGHT INTO LANSDOWNE ROAD VIA LUZUKO AND DRIFTSAND OLD FAURE BACK INTO LANSDOWNE ROAD RIGHT INTO MEW WAY LEFT INTO PAMA ROAD RIGHT INTO KUSASA ROAD INTO MAKABENI ROAD LEFT INTO SPINE ROAD INTO LWANDLE DRIVE TNTO ALBERTINA SISULU INTO MONGEZI ROAD INTO LAWULO RIGHT TO LANSDOWNE INTO TUTU AVENUE RIGHT INTO LANSDOWNE ROAD LEFT INTO LINDELA ROAD TO MAKAZA AND RETURN VIA THE SAME ROUTE. E 81:KUWAIT-MACASSAR _____ FROM SITE C, KUWAIT RANK RIGHT INTO SOLOMON TSHUKU LEFT INTO LANSDOWNE ROAD RIGHT INTO MEW WAY LEFT INTO PAMA ROAD LEFT INTO BONGA DRIVE (M45) INTO SULANI DRIVE INTO NYATHI AVENUE INTO LANSDOWNE ROAD RIGHT INTO FUKUTHA ROAD INTO CEKETHA ROAD TO MACASSAR AND RETURN VIA THE SAME ROUTE. ADDITIONAL AUTHORITY _____ E98-KHAYELITSHA - UMTATA _____ FROM THE TAXI RANK AT THE TREK GARAGE IN LANSDOWNE ROAD KHAYELITSHA, LEFT INTO MEW WAY, LEFT ONTO R300, ONTO N1, ALONG N1 TO BEAUFORT WEST, INTO DONKIN STREET, RIGHT INTO VOORTREKKER STREET, INTO R61, ALONG R61 TO ABERDEEN, LEFT ONTO R57 TO GRAAFF REINET, THEN ALONG THE R61 TO QUEENSTOWN, RIGHT INTO ROBERTSON ROAD, RIGHT INTO CALDERWOOD STREET TO TAXI RANK IN CALDERWOOD STREET QUEENSTOWN, INTO R61 TO TAXI RANK IN UMTATA AND RETURN ALONG THE SAME ROUTE. 060-KHAYELITSHA - MDANTSANE _____ FROM KHAYELITSHA LEFT INTO MEW WAY, LEFT ONTO R300, RIGHT ONTO N1 ALONG Ν1 TO BEAUFORT WEST RIGHT ONTO R61 TO ABERDEEN, RIGHT ONTO R63 TO KEISKAMMAHOEK, PROCEED ALONG R352 TO TANDALA, LEFT ONTO N2 TO KING WILLIAMS TOWN, RIGHT INTO WELLINGTON STREET TO TAXI RANK IN KING WILLIAMS TOWN, MDANTSANE AND RETURN THE SAME ROUTE. 061-KHAYELITSHA - MDANTSANE

FROM KHAYELITSHA LEFT INTO MEW WAY, RIGHT ONTO N2, PAST SOMERSET WEST, GRABOUW, CALEDON, SWELLENDAM, RIVERSDALE, GEORGE, KNYSNA, HUMANSDORP, PORT ELIZABETH, GRAHAMSTOWN TO FISH RIVER NEAR PEDDIE AND RAY TO KING WILLIAMS TOWN MDANTSANE AND RETURN THE SAME ROUTE. E97-KHAYELITSHA - MDANTSANE _____ FROM TAXI RANK AT THE TREK GARAGE IN KHAYELITSHA, INTO LANSDOWNE ROAD, LEFT INTO MEW WAY, RIGHT ONTO N2, ALONG N2 TO PORT ELIZABETH, INTO R72, ALONG R72 TO TAXI RANK IN MDANTSANE AND RETURN ALONG THE SAME ROUTE SUBJECT TO THE CONDITION THAT ON THE FORWARD JOURNEY NO PASSENGERS ARE PICKED -UP AFTER LEAVING KHAYELITSHA AND ON THE RETURN JOURNEY NO PASSENGERS ARE DROPPED-OFF BEFORE REACHING KHAYELITSHA. M51-KHAYELITSHA - MATATIELE _____ FROM TAXI RANK AT THE TREK GARAGE IN LANSDOWNE ROAD KHAYELITSHA, LEFT TNTO MEW-WAY, LEFT ONTO R300, ONTO N1 ALONG N1 TO BEAUFORT WEST, INTO DONKIN STREET, RIGHT INTO VOORTREKKER STREET, INTO R61 TO ABERDEEN, LEFT ONTO R57 TO GRAAF REINET, LEFT ONTO N10 TO MIDDELBURG, LEFT ONTO R58 TO STEYNSBURG, MOLTENO, DORDRECHT, ELLIOT, INDWE, MACLAER, MOUNT FLETCHER STRAIGHT TO MATATIELE AND RETURN THE SAME ROUTE. E20-KHAYELITSHA - TSOLO _____ FROM TAXI RANK AT THE TREK GARAGE KHAYELITSHA, INTO LANSDOWNE ROAD, LEFT INTO MEW WAY, LEFT ONTO N2, ALONG N2, LEFT ONTO R300 TOWARDS N1, ONTO N1, ALONG N1 TO RICHMOND, RIGHT ONTO R398, ALONG R398 TO MIDDELBURG, ONTO R56, ALONG R56 TO INDWE, RIGHT ONTO R396, ALONG R396 TO TAXI RANK AT TSOLO AND RETURN ALONG THE SAME ROUTE. F61-KHAYELITSHA - TELLE BRIDGE FROM TAXI RANK AT TREK GARAGE IN LANSDOWNE ROAD KHAYELITSHA, LEFT INTO MEW WAY, LEFT ONTO N2, ALONG N2 TO R300, ONTO R300 TO N1, ONTO N1 TO COLESBERG, RIGHT ONTO R58 TO LADY GREY, RIGHT ONTO R393 TO STERKSPRUIT ONTO PALMIET AТ TELLE BRIDGE AND RETURN ALONG THE SAME ROUTE. L80-KHAYELITSHA - WILLOWVALE _____ FROM TAXI RANK AT THE TREK GARAGE IN LANSDOWNE ROAD KHAYELITSHA, LEFT INTO MEW WAY, LEFT ONTO R300, ONTO N1 ALONG N1 TO BEAUFORT WEST, INTO DONKIN STREET, RIGHT INTO VOORTREKKER STREET, INTO R61, ALONG R61 TO ABERDEEN, LEFT ONTO R57 TO GRAAFF REINET, THEN ALONG THE R61 TO QUEENSTOWN, COFIMVABA, TSOMO, NGQAMAKHWE, BUTTERWORTH, IDUTYWA STRAIGHT TO WILLOWVALE AND RETURN. 537 KHAYELITSHA - EAST LONDON _____ FROM THE TREK GARAGE IN LANSDOWNE ROAD KHAYELITSHA, LEFT INTO MEW WAY, LEFT ONTO N2, LEFT ONTO R300, ONTO N1, ALONG N1 UNTIL BEAUFORT WEST, RIGHT INTO

R61, ALONG R61 TOWARDS GRAAFF REINETTE, TURN RIGHT TO PORT ELIZABETH, THROUGH JANSENVILLE, SOMERSET EAST, ADELAIDE, FORT BEAUFORT, MADALA, ALICE. KING WILLIAMS TOWN TO EAST LONDON AND RETURN ALONG THE SAME ROUTE. C38-KHAYELITSHA - QUEENSTOWN _____ FROM THE TAXI RANK AT THE TREK GARAGE IN LANSDOWNE ROAD KHAYELITSHA, LEFT INTO MEW WAY, LEFT ONTO R300, ONTO N1, ALONG N1 TO BEAUFORT WEST, INTO DONKIN STREET, RIGHT INTO VOORTREKKER STREET, INTO R61, ALONG R61 TO ABERDEEN, LEFT ONTO R57 TO GRAAFF REINET, THEN ALONG THE R61 TO QUEENSTOWN, RIGHT INTO ROBERTSON ROAD, RIGHT INTO CALDERWOOD STREET TO TAXI RANK IN CALDERWOOD STREET QUEENSTOWN AND RETURN ALONG THE SAME ROUTE. F55-KHAYELITSHA - KING WILLIAMSTOWN _____ FROM TAXI RANK AT THE TREK GARAGE IN KHAYELITSHA, INTO LANSDOWNE ROAD, LEFT INTO MEW WAY, RIGHT ONTO N2, ALONG N2 TO KING WILLIAMSTOWN AND RETURN ALONG THE SAME ROUTE. L79-KHAYELITSHA - LADY FRERE _____ FROM TAXI RANK AT THE TREK GARAGE IN LANSDOWNE ROAD KHAYELITSHA, LEFT TNTO MEW WAY, LEFT ONTO R300, ONTO N1 ALONG N1 TO BEAUFORT WEST INTO DONKIN STREET, RIGHT INTO VOORTREKKER STREET, INTO R61, ALONG R61 TO ABERDEEN, LEFT ONTO R57 TO GRAAF REINET, THEN ALONG THE R61 TO OUEENSTOWN, STRAIGHT TO LADY FRERE AND RETURN THE SAME ROUTE E9-KHAYELITSHA - EAST LONDON _____ FROM TAXI RANK AT THE TREK GARAGE IN KHAYELITSHA, INTO LANSDOWNE ROAD, LEFT INTO MEW WAY, RIGHT ONTO N2, ALONG N2 TO KING WILLIAMSTOWN, ALONG N2 TO THE AMALINDA OFF-RAMP IN EAST LONDON, PROCEED ALONG THE OFF-RAMP TO THE STOP STREET, TURN RIGHT INTO VOORTREKKER ROAD AND PROCEED ALONG VOORTREKKER ROAD WHICH BECOMES AMALINDA MAIN ROAD TO THE FRERE HOSPITAL, TURN RIGHT INTO LENNOX ROAD AND PROCEED TO THE 4 WAY STOP AT THE ORIENTAL PLAZA, PROCEED ALONG MILNER ROAD TO THE STOP STREET, TURN RIGHT INTO ST. JOHN'S ROAD TO THE ROBOT, THEN TURN LEFT INTO NORT WEST EXPRESS WAY, PROCEED ALONG NORTH WEST EXPRESS WAY WHICH BECOMES BUFFALO STREET, TURN INTO EAST LONDON TAXI CITY RANK AND RETURN. KHAYELITSHA - EAST LONDON ------FROM KHAYELITSHA, LEFT ONTO R300, ONTO N1, ALONG N1, TO BEAUFORT WEST, RIGHT INTO R61 TOWARDS GRAAF REINET, PEASTON, THROUGH JANSENVILLE, SOMERSET, BISHO, MDANTSANE, EAST LONDON AND RETURN THE SAME ROUTE. KHAYELITSHA - JOHNANNESBURG _____ FROM KHAYELITSHA INTO MEW WAY, RIGHT INTO N2 LEFT TO R300 ONTO N1 ALONG Ν1 TO LAINGSBURG, BEAUFORT WEST STRAIGHT INTO N1, THREE SISTER, TURN LEFT N12 VICTORIA WEST BRITSTOWN, HOPE TOWN, BLOEMHOF, KIMBERLEY, WARRENTON, HOPSTAD, VENTERSDORP, POTCHEFSTROOM, JOHANNESBURG AND RETURN.

OP.8246292. (2) NTSANGANI SEMI GEORGE SG ID NO 5203155736080. (3) DISTRICT: WYNBERG. POSTAL ADDRESS: L 535 SITE B, KHAYELITSHA, 7784 C/O CODETA - KHAYELITSHA CODETA KUWAIT RANK; SOLOMON, TSHUKU AVE; TRUST FUND OFFICE, SITE C; KHAYELITSHA, 7784. (4) ADDITIONAL AUTHORITY, PERMIT NO. 1795074/0 FROM NTSANGANI SEMI GEORGE SG (13 X PASSENGERS, DISTRICT: WYNBERG). (5) 1 X 13 PASSENGERS. (6) THE CONVEYANCE OF TAXI PASSENGERS. (7) AUTHORITY:

Permit No. 1795074/0 473 - KHAYELITSHA - SEA POINT

FROM TAXI RANK AT SITE C KHAYELITSHA, LEFT INTO LANSDOWNE ROAD TOWARDS MEW WAY, LEFT AT TRAFFIC SIGNAL AT MEW WAY, LEFT ONTO N2, PROCEED ALONG N2 WHICH BECOMES SETTLERS WAY, ALONG SETTLERS WAY, EASTERN BOULEVARD, INTO TABLE BAY BOULEVARD, RIGHT INTO WESTERN BOULEVARD, ALONG WESTERN BOULEVARD, LEFT INTO ASHSTEAD ROAD, RIGHT INTO MAIN ROAD TO REGENT STREET, RIGHT INTO QUEENS ROAD SEA POINT AND RETURN AS FOLLOWS: INTO REGENT STREET, INTO MAIN ROAD, ALONG MAIN ROAD WHICH BECOMES SOMERSET ROAD, LEFT INTO BUITENGRACHT STREET, RIGHT INTO HANS STRIJDOM AVE, LEFT INTO HEERENGRACHT, RIGHT INTO HERTZOG BOULEVARD, RIGHT INTO OSWALD PIROW STREET, RIGHT INTO TOP DECK CAPE TOWN RAILWAY STATION, LEFT INTO OSWALD PIROW STREET, RIGHT INTO EASTERN BOULEVARD, SETTLERS WAY, N2, MEW WAY, LANSDOWNE ROAD TO SITE C KHAYELITSHA SUBJECT TO THE CONDITION THAT PASSENGERS ARE NOT PICKED UP IN SEA POINT AND SUBJECT FURTHER TO THE CONDITION THAT PASSENGERS ARE ONLY PICKED UP AT TOP DECK CAPE TOWN RAILWAY STATION ON THE RETURN JOURNEY. 607 KHAYELITSHA - CAPE TOWN

FROM TAXI RANK AT SITE C, KHAYELITSHA, RIGHT INTO HOZA STREET, LEFT INTO LANSDOWNE ROAD TOWARDS MEW WAY, LEFT AT TRAFFIC SIGNAL AT MEW WAY, LEFT ONTO N2, PROCEED ALONG N2 WHICH BECOMES SETTLERS WAY, ALONG SETTLERS WAY, INTO EASTERN BOULEVARD, LEFT INTO OSWALD PIROW STREET, RIGHT INTO TOP DECK CAPE TOWN RAILWAY STATION CAPE TOWN AND RETURN ALONG THE SAME ROUTE.

D27 KHAYELITSHA - SEA POINT

FROM TAXI RANK AT SITE C KHAYELITSHA, LEFT INTO LANSDOWNE ROAD, LEFT INTO MEW WAY, LEFT ONTO N2, PROCEED ALONG N2 WHICH BECOMES SETTLERS WAY, ALONG SETTLERS WAY, INTO EASTERN BOULEVARD, INTO TABLE BAY BOULEVARD, INTO BUITENGRACHT STREET, RIGHT INTO SOMERSET ROAD, ALONG MAIN ROAD, INTO REGENT STREET SEA POINT AND RETURN AS FOLLOWS: INTO REGENT STREET, INTO MAIN ROAD, INTO SOMERSET ROAD, LEFT INTO BUITENGRACHT STREET, RIGHT INTO HANS STRIJDOM AVENUE, LEFT INTO HEERENGRACHT ROAD, RIGHT INTO HERTZOG BOULEVARD, RIGHT INTO OSWALD PIROW STREET, RIGHT INTO TOP DECK CAPE TOWN RAILWAY STATION CAPE TOWN, LEFT INTO OSWALD PIROW STREET, RIGHT INTO EASTERN BOULEVARD, INTO SETTLERS WAY, INTO MEW WAY, INTO LANSDOWNE ROAD TO TAXI RANK AT SITE C KHAYELITSHA SUBJECT TO THE FOLLOWING CONDITIONS: 1) THAT PASSENGERS ARE NOT PICKED UP IN SEA POINT, 2) SUBJECT TO THE CONDITION THAT PASSENGERS ARE ONLY PICKED UP AT TOP DECK CAPE TOWN RAILWAY STATION ON THE RETURN JOURNEY AND 3) SUBJECT TO THE CONDITION THAT NO PASSENGERS ARE SET DOWN OR PICKED-UP ON WESTERN BOULEVARD.

ADDITIONAL AUTHORITY _____ L80 KHAYELITSHA - WILLOWVALE _____ FROM TAXI RANK AT THE TREK GARAGE IN LANSDOWNE ROAD KHAYELITSHA, LEFT TNTO MEW WAY, LEFT ONTO R300, ONTO N1 ALONG N1 TO BEAUFORT WEST, INTO DONKIN STREET, RIGHT INTO VOORTREKKER STREET, INTO R61, ALONG R61 TO ABERDEEN, LEFT ONTO R57 TO GRAAFF REINET, THEN ALONG THE R61 TO QUEENSTOWN, COFIMVABA, TSOMO, NGQAMAKHWE, BUTTERWORTH, IDUTYWA STRAIGHT TO WILLOWVALE AND RETURN. 537 KHAYELITSHA - EAST LONDON FROM THE TREK GARAGE IN LANSDOWNE ROAD KHAYELITSHA, LEFT INTO MEW WAY, LEFT ONTO N2, LEFT ONTO R300, ONTO N1, ALONG N1 UNTIL BEAUFORT WEST, RIGHT TNTO R61, ALONG R61 TOWARDS GRAAFF REINETTE, TURN RIGHT TO PORT ELIZABETH, THROUGH JANSENVILLE, SOMERSET EAST, ADELAIDE, FORT BEAUFORT, MADALA, ALTCE. KING WILLIAMS TOWN TO EAST LONDON AND RETURN ALONG THE SAME ROUTE. C38 KHAYELITSHA - QUEENSTOWN ------FROM THE TAXI RANK AT THE TREK GARAGE IN LANSDOWNE ROAD KHAYELITSHA, LEFT INTO MEW WAY, LEFT ONTO R300, ONTO N1, ALONG N1 TO BEAUFORT WEST, INTO DONKIN STREET, RIGHT INTO VOORTREKKER STREET, INTO R61, ALONG R61 TO ABERDEEN, LEFT ONTO R57 TO GRAAFF REINET, THEN ALONG THE R61 TO OUEENSTOWN, RIGHT INTO ROBERTSON ROAD, RIGHT INTO CALDERWOOD STREET TO TAXI RANK IN CALDERWOOD STREET QUEENSTOWN AND RETURN ALONG THE SAME ROUTE. F55 KHAYELITSHA - KING WILLIAMSTOWN FROM TAXI RANK AT THE TREK GARAGE IN KHAYELITSHA, INTO LANSDOWNE ROAD, LEFT INTO MEW WAY, RIGHT ONTO N2, ALONG N2 TO KING WILLIAMSTOWN AND RETURN ALONG THE SAME ROUTE. L79 KHAYELITSHA - LADY FRERE _____ _ _ _ _ _ _ FROM TAXI RANK AT THE TREK GARAGE IN LANSDOWNE ROAD KHAYELITSHA, LEFT TNTO MEW WAY, LEFT ONTO R300, ONTO N1 ALONG N1 TO BEAUFORT WEST INTO DONKIN STREET, RIGHT INTO VOORTREKKER STREET, INTO R61, ALONG R61 TO ABERDEEN, LEFT ONTO R57 TO GRAAF REINET, THEN ALONG THE R61 TO QUEENSTOWN, STRAIGHT TO LADY FRERE AND RETURN THE SAME ROUTE. E9 KHAYELITSHA - EAST LONDON _____ FROM TAXI RANK AT THE TREK GARAGE IN KHAYELITSHA, INTO LANSDOWNE ROAD, LEFT INTO MEW WAY, RIGHT ONTO N2, ALONG N2 TO KING WILLIAMSTOWN, ALONG N2 TO THE AMALINDA OFF-RAMP IN EAST LONDON, PROCEED ALONG THE OFF-RAMP TO THE STOP STREET, TURN RIGHT INTO VOORTREKKER ROAD AND PROCEED ALONG VOORTREKKER ROAD WHICH BECOMES AMALINDA MAIN ROAD TO THE FRERE HOSPITAL, TURN RIGHT INTO LENNOX ROAD AND PROCEED TO THE 4 WAY STOP AT THE ORIENTAL PLAZA, PROCEED ALONG MILNER ROAD TO THE STOP STREET, TURN RIGHT INTO ST. JOHN'S ROAD TO

THE ROBOT, THEN TURN LEFT INTO NORTH WEST EXPRESS WAY, PROCEED ALONG NORTH WEST EXPRESS WAY WHICH BECOMES BUFFALO STREET, TURN INTO EAST LONDON TAXI CITY RANK AND RETURN. E98 KHAYELITSHA - UMTATA _____ FROM THE TAXI RANK AT THE TREK GARAGE IN LANSDOWNE ROAD KHAYELITSHA, LEFT INTO MEW WAY, LEFT ONTO R300, ONTO N1, ALONG N1 TO BEAUFORT WEST, INTO DONKIN STREET, RIGHT INTO VOORTREKKER STREET, INTO R61, ALONG R61 TO ABERDEEN, LEFT ONTO R57 TO GRAAFF REINET, THEN ALONG THE R61 TO QUEENSTOWN, RIGHT INTO ROBERTSON ROAD, RIGHT INTO CALDERWOOD STREET TO TAXI RANK IN CALDERWOOD STREET QUEENSTOWN, INTO R61 TO TAXI RANK IN UMTATA AND RETURN ALONG THE SAME ROUTE. 060 KHAYELITSHA - MDANTSANE _____ FROM KHAYELITSHA LEFT INTO MEW WAY, LEFT ONTO R300, RIGHT ONTO N1 ALONG Ν1 TO BEAUFORT WEST RIGHT ONTO R61 TO ABERDEEN, RIGHT ONTO R63 TO KEISKAMMAHOEK, PROCEED ALONG R352 TO TANDALA, LEFT ONTO N2 TO KING WILLIAMS TOWN, RIGHT INTO WELLINGTON STREET TO TAXI RANK IN KING WILLIAMS TOWN, MDANTSANE AND RETURN THE SAME ROUTE. 061 KHAYELITSHA - MDANTSANE _____ FROM KHAYELITSHA LEFT INTO MEW WAY, RIGHT ONTO N2, PAST SOMERSET WEST, GRABOUW, CALEDON, SWELLENDAM, RIVERSDALE, GEORGE, KNYSNA, HUMANSDORP, PORT ELIZABETH, GRAHAMSTOWN TO FISH RIVER NEAR PEDDIE AND RAY TO KING WILLIAMS TOWN MDANTSANE AND RETURN THE SAME ROUTE. E97 KHAYELITSHA - MDANTSANE FROM TAXI RANK AT THE TREK GARAGE IN KHAYELITSHA, INTO LANSDOWNE ROAD, LEFT INTO MEW WAY, RIGHT ONTO N2, ALONG N2 TO PORT ELIZABETH, INTO R72, ALONG R72 TO TAXI RANK IN MDANTSANE AND RETURN ALONG THE SAME ROUTE SUBJECT TO THE CONDITION THAT ON THE FORWARD JOURNEY NO PASSENGERS ARE PICKED -UP AFTER LEAVING KHAYELITSHA AND ON THE RETURN JOURNEY NO PASSENGERS ARE DROPPED-OFF BEFORE REACHING KHAYELITSHA. M51 KHAYELITSHA - MATATIELE _____ FROM TAXI RANK AT THE TREK GARAGE IN LANSDOWNE ROAD KHAYELITSHA, LEFT INTO MEW-WAY, LEFT ONTO R300, ONTO N1 ALONG N1 TO BEAUFORT WEST, INTO DONKIN STREET, RIGHT INTO VOORTREKKER STREET, INTO R61 TO ABERDEEN, LEFT ONTO R57 TO GRAAF REINET, LEFT ONTO N10 TO MIDDELBURG, LEFT ONTO R58 TO STEYNSBURG, MOLTENO, DORDRECHT, ELLIOT, INDWE, MACLAER, MOUNT FLETCHER STRAIGHT TO MATATIELE AND RETURN THE SAME ROUTE. E20 KHAYELITSHA - TSOLO _____ FROM TAXI RANK AT THE TREK GARAGE KHAYELITSHA, INTO LANSDOWNE ROAD, LEFT INTO MEW WAY, LEFT ONTO N2, ALONG N2, LEFT ONTO R300 TOWARDS N1, ONTO N1, ALONG N1 TO RICHMOND, RIGHT ONTO R398, ALONG R398 TO MIDDELBURG, ONTO R56,

ALONG R56 TO INDWE, RIGHT ONTO R396, ALONG R396 TO TAXI RANK AT TSOLO AND RETURN ALONG THE SAME ROUTE.

F61 KHAYELITSHA - TELLE BRIDGE _____ FROM TAXI RANK AT TREK GARAGE IN LANSDOWNE ROAD KHAYELITSHA, LEFT INTO MEW WAY, LEFT ONTO N2, ALONG N2 TO R300, ONTO R300 TO N1, ONTO N1 TO COLESBERG. RIGHT ONTO R58 TO LADY GREY, RIGHT ONTO R393 TO STERKSPRUIT ONTO PALMIET AТ TELLE BRIDGE AND RETURN ALONG THE SAME ROUTE. KHAYELITSHA - EAST LONDON _____ FROM KHAYELITSHA, LEFT ONTO R300, ONTO N1, ALONG N1, TO BEAUFORT WEST, RIGHT INTO R61 TOWARDS GRAAF REINET, PEASTON, THROUGH JANSENVILLE, SOMERSET, BISHO, MDANTSANE, EAST LONDON AND RETURN THE SAME ROUTE. KHAYELITSHA - JOHNANNESBURG _____ FROM KHAYELITSHA INTO MEW WAY, RIGHT INTO N2 LEFT TO R300 ONTO N1 ALONG Ν1 TO LAINGSBURG, BEAUFORT WEST STRAIGHT INTO N1, THREE SISTER, TURN LEFT N12 VICTORIA WEST BRITSTOWN, HOPE TOWN, BLOEMHOF, KIMBERLEY, WARRENTON, HOPSTAD, VENTERSDORP, POTCHEFSTROOM, JOHANNESBURG AND RETURN. OP.8246293. (2) NTSANGANI SEMI GEORGE SG ID NO 5203155736080. (3) DISTRICT: WYNBERG. POSTAL ADDRESS: L 535 SITE B, KHAYELITSHA, 7784 C/O CODETA - KHAYELITSHA CODETA KUWAIT RANK; SOLOMON, TSHUKU AVE; TRUST FUND OFFICE, SITE C; KHAYELITSHA, 7784. (4) ADDITIONAL AUTHORITY, PERMIT NO. 1779785/3 FROM NTSANGANI SEMI GEORGE SG (15 X PASSENGERS, DISTRICT: WYNBERG). (5) 1 X 15 PASSENGERS. (6) THE CONVEYANCE OF TAXI PASSENGERS. (7) AUTHORITY: Permit No. 1779785/3 P 99 WESBANK - CAPE TOWN _____ FROM WESBANK MAIN ROAD, ALONG HINDLE ROAD, LEFT INTO R300 ALONG R300 ONTO N2, ALONG N2 WHICH BECOMES SETTLERS WAY, LEFT ONTO OFF-RAMP AT MOWBRAY, RIGHT INTO MAIN ROAD WHICH BECOMES VICTORIA ROAD, INTO SIR LOWRY ROAD RIGHT INTO OSWALD PIROW ROAD, LEFT INTO TOP DECK CAPE TOWN RAILWAY STATION CAPE TOWN AND RETURN ALONG THE SAME ROUTE. THE FOLLOWING CONDITIONS WILL BE IMPOSED ON THIS OPERATING LICENCE IN TERMS OF SECTION 57(5) OF THE NLTA: 1. THAT THE VEHICLE LINKED TO THE OPERATING LICENCE, WHILST IN A PUBLIC TRANSPORT FACILITY IS OPERATED IN ACCORDANCE WITH THE MANAGEMENT PRACTICES AND OR REGULATIONS THAT THE MUNICIPALITY HAS PUT IN PLACE AT THE FACILITY. 2. THAT THE OPERATOR AT ALL TIMES ADHERES TO THE CODE OF CONDUCT AND MINIMUM STANDARD CONSTITUTION AS SPECIFIED BY THE OFFICE OF THE PROVINCIAL TRANSPORT REGISTRAR. 3. THAT THE SERVICE AUTHORIZED BY THE OPERATING LICENCE IS PROVIDED ON A DAILY BASIS. WHERE THE VEHICLE IS INOPERATIVE FOR A PERIOD OF MORE THAN Α WEEK, THE ONUS IS ON THE OPERATOR TO INFORM THE REGULATORY ENTITY AND THE OFFICE OF THE PROVINCIAL TRANSPORT REGISTRAR OF SUCH INACTIVITY. 4. THAT THE SERVICE AUTHORIZED BY THE OPERATING LICENCE IS PROVIDED WITH А

VEHICLE THAT IS AT ALL TIMES COMPLIANT WITH THE CONDITIONS OF THE NATIONAL. ROAD TRAFFIC ACT (93 OF 1996) AND THE NATIONAL LAND TRANSPORT ACT (ACT 5 OF 2009). 5. THAT THE SERVICE AUTHORIZED BY THE OPERATING LICENCES IS AT ALL TIMES PROVIDED IN A MANNER THAT IS SAFE FOR PASSENGERS AND THAT PASSENGERS ARE ΑТ ALL TIMES TREATED WITH RESPECT AND DIGNITY. 6. THAT PASSENGERS ARE NOT PICKED UP AT ANY OTHER MINIBUS-TAXI FACILITY OTHER THAN THOSE SPECIFIED IN THE OPERATING LICENCE. 7. THAT THE OPERATOR ONLY PROVIDES MINIBUS-TAXI TYPE SERVICES ON THE ROUTE(S) AUTHORIZED BY THE OPERATING LICENCE. 8. THAT THE OPERATING LICENCE ONLY BE USED IN RESPECT OF THE VEHICLE SPECIFIED THEREIN. 9. THAT THE OPERATOR ONLY DISPLAYS THE LOGO OF THE ASSOCIATION HE OR SHE ΤS REGISTERED WITH. 10. THE OPERATING LICENCE WILL BE SUMMARILY CANCELLED IN THE EVENT OF THE OPERATOR RESIGNING FROM THE ASSOCIATION WHO PROVIDED THE SUPPORT LETTER FOR THE GRANTING OF THE APPLICATION. 11. IN THE EVENT OF THE OPERATOR BEING DEREGISTERED BY THE OFFICE OF THE PROVINCIAL TRANSPORT REGISTRAR, THE OPERATING LICENCE WILL BE CANCELLED IMMEDIATELY. 12. THE OPERATOR MUST ENSURE THAT THE DRIVER OF THE VEHICLE SPECIFIED IN THE OPERATING LICENCE IS PROPERLY LICENCED AND HOLD THE REQUIRED PROFESSIONAL DRIVING PERMIT (PRDP). 13. A DUPLICATE ORIGINAL OPERATING LICENCE MARKED "FOR THE FILE" HAS BEEN ISSUED FOR THE SAME VEHICLE. THE SERIAL NUMBER OF THIS FACE VALUE DOCUMENT IS 3437861 THIS DUPLICATE DOCUMENT MUST BE KEPT IN A SAFE PLACE BY THE OPERATOR (NOT IN THE VEHICLE) AND CANNOT BE USED TO PROVIDE ANY FORM OF PUBLIC TRANSPORT SERVICE. 14. WHERE THE ORIGINAL OPERATING LICENCE "MARKED FOR THE VEHICLE" IS LOST OR DAMAGED, THE HOLDER MUST IMMEDIATELY APPLY FOR A DUPLICATE OPERATING LICENCE. THE DUPLICATE ORIGINAL OPERATING LICENCE MARKED "FOR THE FILE" MAY HOWEVER BE USED BY THE OPERATOR DURING COURT CASES TO SHOW THAT THE VEHICLE IS LINKED TO A VALID OPERATING LICENCE. 15. WHERE THE DUPLICATE ORIGINAL OPERATING LICENCE MARKED "FOR THE FILE" TS USED TO PROVIDE A PUBLIC TRANSPORT SERVICE WITH A VEHICLE NOT SPECIFIED THEREIN (DIFFERENT REGISTRATION, CHASSIS OR ENGINE NUMBER), THE OPERATING LICENCE WILL BE SUMMARILY WITHDRAWN USING THE PROVISIONS OF SECTION 79 OF THE NATIONAL LAND TRANSPORT ACT (ACT NO.5 OF 2009). IN SUCH CASES, THE OPERATOR WILL HAVE TO SURRENDER BOTH ORIGINAL OPERATING LICENCES AS WELL AS DISTINGUISHING MARKS RELATING TO THE SERVICE. ADDITIONAL AUTHORITY _____ L80 KHAYELITSHA - WILLOWVALE FROM TAXI RANK AT THE TREK GARAGE IN LANSDOWNE ROAD KHAYELITSHA, LEFT TNTO MEW WAY, LEFT ONTO R300, ONTO N1 ALONG N1 TO BEAUFORT WEST, INTO DONKIN STREET, RIGHT INTO VOORTREKKER STREET, INTO R61, ALONG R61 TO ABERDEEN, LEFT ONTO R57 TO GRAAFF REINET, THEN ALONG THE R61 TO QUEENSTOWN, COFIMVABA, TSOMO, NGQAMAKHWE, BUTTERWORTH, IDUTYWA STRAIGHT TO WILLOWVALE

AND RETURN. 537 KHAYELITSHA - EAST LONDON ------FROM THE TREK GARAGE IN LANSDOWNE ROAD KHAYELITSHA, LEFT INTO MEW WAY, LEFT ONTO N2, LEFT ONTO R300, ONTO N1, ALONG N1 UNTIL BEAUFORT WEST, RIGHT TNTO R61, ALONG R61 TOWARDS GRAAFF REINETTE, TURN RIGHT TO PORT ELIZABETH, THROUGH JANSENVILLE, SOMERSET EAST, ADELAIDE, FORT BEAUFORT, MADALA, ALICE. KING WILLIAMS TOWN TO EAST LONDON AND RETURN ALONG THE SAME ROUTE. C38 KHAYELITSHA - QUEENSTOWN ------FROM THE TAXI RANK AT THE TREK GARAGE IN LANSDOWNE ROAD KHAYELITSHA, LEFT INTO MEW WAY, LEFT ONTO R300, ONTO N1, ALONG N1 TO BEAUFORT WEST, INTO DONKIN STREET, RIGHT INTO VOORTREKKER STREET, INTO R61, ALONG R61 TO ABERDEEN, LEFT ONTO R57 TO GRAAFF REINET, THEN ALONG THE R61 TO QUEENSTOWN, RIGHT INTO ROBERTSON ROAD, RIGHT INTO CALDERWOOD STREET TO TAXI RANK IN CALDERWOOD STREET QUEENSTOWN AND RETURN ALONG THE SAME ROUTE. F55 KHAYELITSHA - KING WILLIAMSTOWN ROUTE DESCRIPTION FROM TAXI RANK AT THE TREK GARAGE IN KHAYELITSHA, INTO LANSDOWNE ROAD, LEFT INTO MEW WAY, RIGHT ONTO N2, ALONG N2 TO KING WILLIAMSTOWN AND RETURN ALONG THE SAME ROUTE. L79 KHAYELITSHA - LADY FRERE _____ FROM TAXI RANK AT THE TREK GARAGE IN LANSDOWNE ROAD KHAYELITSHA, LEFT TNTO MEW WAY, LEFT ONTO R300, ONTO N1 ALONG N1 TO BEAUFORT WEST INTO DONKIN STREET, RIGHT INTO VOORTREKKER STREET, INTO R61, ALONG R61 TO ABERDEEN, LEFT ONTO R57 TO GRAAF REINET, THEN ALONG THE R61 TO QUEENSTOWN, STRAIGHT TO LADY FRERE AND RETURN THE SAME ROUTE. E9 KHAYELITSHA - EAST LONDON _____ FROM TAXI RANK AT THE TREK GARAGE IN KHAYELITSHA, INTO LANSDOWNE ROAD, LEFT INTO MEW WAY, RIGHT ONTO N2, ALONG N2 TO KING WILLIAMSTOWN, ALONG N2 TO THE AMALINDA OFF-RAMP IN EAST LONDON, PROCEED ALONG THE OFF-RAMP TO THE STOP STREET, TURN RIGHT INTO VOORTREKKER ROAD AND PROCEED ALONG VOORTREKKER ROAD WHICH BECOMES AMALINDA MAIN ROAD TO THE FRERE HOSPITAL, TURN RIGHT INTO LENNOX ROAD AND PROCEED TO THE 4 WAY STOP AT THE ORIENTAL PLAZA, PROCEED ALONG MILNER ROAD TO THE STOP STREET, TURN RIGHT INTO ST. JOHN'S ROAD TO THE ROBOT, THEN TURN LEFT INTO NORTH WEST EXPRESS WAY, PROCEED ALONG NORTH WEST EXPRESS WAY WHICH BECOMES BUFFALO STREET, TURN INTO EAST LONDON TAXI CITY RANK AND RETURN. E98 KHAYELITSHA - UMTATA FROM THE TAXI RANK AT THE TREK GARAGE IN LANSDOWNE ROAD KHAYELITSHA, LEFT INTO MEW WAY, LEFT ONTO R300, ONTO N1, ALONG N1 TO BEAUFORT WEST, INTO

DONKIN STREET, RIGHT INTO VOORTREKKER STREET, INTO R61, ALONG R61 TO

ABERDEEN, LEFT ONTO R57 TO GRAAFF REINET, THEN ALONG THE R61 TO QUEENSTOWN, RIGHT INTO ROBERTSON ROAD, RIGHT INTO CALDERWOOD STREET TO TAXI RANK IN CALDERWOOD STREET QUEENSTOWN, INTO R61 TO TAXI RANK IN UMTATA AND RETURN ALONG THE SAME ROUTE. 060 KHAYELITSHA - MDANTSANE _____ FROM KHAYELITSHA LEFT INTO MEW WAY, LEFT ONTO R300, RIGHT ONTO N1 ALONG Ν1 TO BEAUFORT WEST RIGHT ONTO R61 TO ABERDEEN, RIGHT ONTO R63 TO KEISKAMMAHOEK, PROCEED ALONG R352 TO TANDALA, LEFT ONTO N2 TO KING WILLIAMS TOWN, RIGHT INTO WELLINGTON STREET TO TAXI RANK IN KING WILLIAMS TOWN, MDANTSANE AND RETURN THE SAME ROUTE. 061 KHAYELITSHA - MDANTSANE _____ FROM KHAYELITSHA LEFT INTO MEW WAY, RIGHT ONTO N2, PAST SOMERSET WEST, GRABOUW, CALEDON, SWELLENDAM, RIVERSDALE, GEORGE, KNYSNA, HUMANSDORP, PORT ELIZABETH, GRAHAMSTOWN TO FISH RIVER NEAR PEDDIE AND RAY TO KING WILLIAMS TOWN MDANTSANE AND RETURN THE SAME ROUTE. E97 KHAYELITSHA - MDANTSANE ------FROM TAXI RANK AT THE TREK GARAGE IN KHAYELITSHA, INTO LANSDOWNE ROAD, LEFT INTO MEW WAY, RIGHT ONTO N2, ALONG N2 TO PORT ELIZABETH, INTO R72, ALONG R72 TO TAXI RANK IN MDANTSANE AND RETURN ALONG THE SAME ROUTE SUBJECT TO THE CONDITION THAT ON THE FORWARD JOURNEY NO PASSENGERS ARE PICKED -UP AFTER LEAVING KHAYELITSHA AND ON THE RETURN JOURNEY NO PASSENGERS ARE DROPPED-OFF BEFORE REACHING KHAYELITSHA. M51 KHAYELITSHA - MATATIELE _____ FROM TAXI RANK AT THE TREK GARAGE IN LANSDOWNE ROAD KHAYELITSHA, LEFT TNTO MEW-WAY, LEFT ONTO R300, ONTO N1 ALONG N1 TO BEAUFORT WEST, INTO DONKIN STREET, RIGHT INTO VOORTREKKER STREET, INTO R61 TO ABERDEEN, LEFT ONTO R57 TO GRAAF REINET, LEFT ONTO N10 TO MIDDELBURG, LEFT ONTO R58 TO STEYNSBURG, MOLTENO, DORDRECHT, ELLIOT, INDWE, MACLAER, MOUNT FLETCHER STRAIGHT TO MATATIELE AND RETURN THE SAME ROUTE. E20 KHAYELITSHA - TSOLO -----FROM TAXI RANK AT THE TREK GARAGE KHAYELITSHA, INTO LANSDOWNE ROAD, LEFT INTO MEW WAY, LEFT ONTO N2, ALONG N2, LEFT ONTO R300 TOWARDS N1, ONTO N1, ALONG N1 TO RICHMOND, RIGHT ONTO R398, ALONG R398 TO MIDDELBURG, ONTO R56, ALONG R56 TO INDWE, RIGHT ONTO R396, ALONG R396 TO TAXI RANK AT TSOLO AND RETURN ALONG THE SAME ROUTE. F61 KHAYELITSHA - TELLE BRIDGE _____ FROM TAXI RANK AT TREK GARAGE IN LANSDOWNE ROAD KHAYELITSHA, LEFT INTO MEW WAY, LEFT ONTO N2, ALONG N2 TO R300, ONTO R300 TO N1, ONTO N1 TO COLESBERG, RIGHT ONTO R58 TO LADY GREY, RIGHT ONTO R393 TO STERKSPRUIT ONTO PALMIET ΑТ TELLE BRIDGE AND RETURN ALONG THE SAME ROUTE.

KHAYELITSHA - EAST LONDON

FROM KHAYELITSHA, LEFT ONTO R300, ONTO N1, ALONG N1, TO BEAUFORT WEST, RIGHT INTO R61 TOWARDS GRAAF REINET, PEASTON, THROUGH JANSENVILLE, SOMERSET, BISHO, MDANTSANE, EAST LONDON AND RETURN THE SAME ROUTE. KHAYELITSHA - JOHNANNESBURG

FROM KHAYELITSHA INTO MEW WAY, RIGHT INTO N2 LEFT TO R300 ONTO N1 ALONG N1

TO LAINGSBURG, BEAUFORT WEST STRAIGHT INTO N1, THREE SISTER, TURN LEFT N12

VICTORIA WEST BRITSTOWN, HOPE TOWN, BLOEMHOF, KIMBERLEY, WARRENTON, HOPSTAD, VENTERSDORP, POTCHEFSTROOM, JOHANNESBURG AND RETURN.

OP.8246294. (2) DYONASE MSINDWANA M ID NO 3901017775087. (3) DISTRICT: WYNBERG. POSTAL ADDRESS: 3692 LOWER CROSS ROADS, LOWER CROSS ROADS, 7750 C/O CODETA - KHAYELITSHA CODETA KUWAIT RANK; SOLOMON, TSHUKU AVE; TRUST FUND OFFICE, SITE C; KHAYELITSHA, 7784. (4) ADDITIONAL AUTHORITY, PERMIT NO. 1529446/4 FROM DYONASE MSINDWANA M (15 X PASSENGERS, DISTRICT: WYNBERG). (5) 1 X 15 PASSENGERS. (6) THE CONVEYANCE OF TAXI PASSENGERS. (7) AUTHORITY:

Permit No. 1529446/4 473 - KHAYELITSHA - SEA POINT

FROM TAXI RANK AT SITE C KHAYELITSHA, LEFT INTO LANSDOWNE ROAD TOWARDS MEW WAY, LEFT AT TRAFFIC SIGNAL AT MEW WAY, LEFT ONTO N2, PROCEED ALONG N2 WHICH BECOMES SETTLERS WAY, ALONG SETTLERS WAY, EASTERN BOULEVARD, INTO TABLE BAY BOULEVARD, RIGHT INTO WESTERN BOULEVARD, ALONG WESTERN BOULEVARD, LEFT INTO ASHSTEAD ROAD, RIGHT INTO MAIN ROAD TO REGENT STREET, RIGHT INTO QUEENS ROAD SEA POINT AND RETURN AS FOLLOWS: INTO REGENT STREET, INTO MAIN ROAD, ALONG MAIN ROAD WHICH BECOMES SOMERSET ROAD, LEFT INTO BUITENGRACHT STREET, RIGHT INTO HANS STRIJDOM AVE, LEFT INTO HEERENGRACHT, RIGHT INTO HERTZOG BOULEVARD, RIGHT INTO OSWALD PIROW STREET, RIGHT INTO TOP DECK CAPE TOWN RAILWAY STATION, LEFT INTO OSWALD PIROW STREET, RIGHT INTO EASTERN BOULEVARD, SETTLERS WAY, N2, MEW WAY, LANSDOWNE ROAD TO SITE C KHAYELITSHA SUBJECT TO THE CONDITION THAT PASSENGERS ARE NOT PICKED UP IN SEA POINT AND SUBJECT FURTHER TO THE CONDITION THAT PASSENGERS ARE ONLY PICKED UP AT TOP DECK CAPE TOWN RAILWAY STATION ON THE RETURN JOURNEY. 607 KHAYELITSHA - CAPE TOWN

FROM TAXI RANK AT SITE C, KHAYELITSHA, RIGHT INTO HOZA STREET, LEFT INTO LANSDOWNE ROAD TOWARDS MEW WAY, LEFT AT TRAFFIC SIGNAL AT MEW WAY, LEFT ONTO N2, PROCEED ALONG N2 WHICH BECOMES SETTLERS WAY, ALONG SETTLERS WAY, INTO EASTERN BOULEVARD, LEFT INTO OSWALD PIROW STREET, RIGHT INTO TOP DECK CAPE TOWN RAILWAY STATION CAPE TOWN AND RETURN ALONG THE SAME ROUTE.

D27 KHAYELITSHA - SEA POINT

FROM TAXI RANK AT SITE C KHAYELITSHA, LEFT INTO LANSDOWNE ROAD, LEFT INTO MEW WAY, LEFT ONTO N2, PROCEED ALONG N2 WHICH BECOMES SETTLERS WAY, ALONG SETTLERS WAY, INTO EASTERN BOULEVARD, INTO TABLE BAY BOULEVARD, INTO BUITENGRACHT STREET, RIGHT INTO SOMERSET ROAD, ALONG MAIN ROAD, INTO REGENT STREET SEA POINT AND RETURN AS FOLLOWS: INTO REGENT STREET, INTO MAIN ROAD, INTO SOMERSET ROAD, LEFT INTO BUITENGRACHT STREET, RIGHT INTO HANS STRIJDOM AVENUE, LEFT INTO HEERENGRACHT ROAD, RIGHT INTO HERTZOG BOULEVARD, RIGHT INTO OSWALD PIROW STREET, RIGHT INTO TOP DECK CAPE TOWN RAILWAY STATION CAPE TOWN, LEFT INTO OSWALD PIROW STREET, RIGHT INTO EASTERN BOULEVARD, INTO SETTLERS WAY, INTO MEW WAY, INTO LANSDOWNE ROAD TO TAXI RANK AT SITE C KHAYELITSHA SUBJECT TO THE FOLLOWING CONDITIONS: 1) THAT PASSENGERS ARE NOT PICKED UP IN SEA POINT, 2) SUBJECT TO THE CONDITION THAT PASSENGERS ARE ONLY PICKED UP AT TOP DECK CAPE TOWN RAILWAY STATION ON THE RETURN JOURNEY AND 3) SUBJECT TO THE CONDITION THAT NO PASSENGERS ARE SET DOWN OR PICKED-UP ON WESTERN BOULEVARD. ADDITIONAL AUTHORITY ------L80 KHAYELITSHA - WILLOWVALE FROM TAXI RANK AT THE TREK GARAGE IN LANSDOWNE ROAD KHAYELITSHA, LEFT INTO MEW WAY, LEFT ONTO R300, ONTO N1 ALONG N1 TO BEAUFORT WEST, INTO DONKIN STREET, RIGHT INTO VOORTREKKER STREET, INTO R61, ALONG R61 TO ABERDEEN, LEFT ONTO R57 TO GRAAFF REINET, THEN ALONG THE R61 TO QUEENSTOWN, COFIMVABA, TSOMO, NGQAMAKHWE, BUTTERWORTH, IDUTYWA STRAIGHT TO WILLOWVALE AND RETURN. 537 KHAYELITSHA - EAST LONDON ------FROM THE TREK GARAGE IN LANSDOWNE ROAD KHAYELITSHA, LEFT INTO MEW WAY, LEFT ONTO N2, LEFT ONTO R300, ONTO N1, ALONG N1 UNTIL BEAUFORT WEST, RIGHT TNTO R61, ALONG R61 TOWARDS GRAAFF REINETTE, TURN RIGHT TO PORT ELIZABETH, THROUGH JANSENVILLE, SOMERSET EAST, ADELAIDE, FORT BEAUFORT, MADALA, ALICE, KING WILLIAMS TOWN TO EAST LONDON AND RETURN ALONG THE SAME ROUTE. C38 KHAYELITSHA - QUEENSTOWN _____ FROM THE TAXI RANK AT THE TREK GARAGE IN LANSDOWNE ROAD KHAYELITSHA, LEFT INTO MEW WAY, LEFT ONTO R300, ONTO N1, ALONG N1 TO BEAUFORT WEST, INTO DONKIN STREET, RIGHT INTO VOORTREKKER STREET, INTO R61, ALONG R61 TO ABERDEEN, LEFT ONTO R57 TO GRAAFF REINET, THEN ALONG THE R61 TO QUEENSTOWN, RIGHT INTO ROBERTSON ROAD, RIGHT INTO CALDERWOOD STREET TO TAXI RANK IN CALDERWOOD STREET QUEENSTOWN AND RETURN ALONG THE SAME ROUTE. F55 KHAYELITSHA - KING WILLIAMSTOWN FROM TAXI RANK AT THE TREK GARAGE IN KHAYELITSHA, INTO LANSDOWNE ROAD, LEFT INTO MEW WAY, RIGHT ONTO N2, ALONG N2 TO KING WILLIAMSTOWN AND RETURN ALONG THE SAME ROUTE. L79 KHAYELITSHA - LADY FRERE _____ FROM TAXI RANK AT THE TREK GARAGE IN LANSDOWNE ROAD KHAYELITSHA, LEFT TNTO MEW WAY, LEFT ONTO R300, ONTO N1 ALONG N1 TO BEAUFORT WEST INTO DONKIN STREET, RIGHT INTO VOORTREKKER STREET, INTO R61, ALONG R61 TO ABERDEEN, LEFT ONTO R57 TO GRAAF REINET, THEN ALONG THE R61 TO QUEENSTOWN, STRAIGHT

TO LADY FRERE AND RETURN THE SAME ROUTE. E9 KHAYELITSHA - EAST LONDON ------FROM TAXI RANK AT THE TREK GARAGE IN KHAYELITSHA, INTO LANSDOWNE ROAD, LEFT INTO MEW WAY, RIGHT ONTO N2, ALONG N2 TO KING WILLIAMSTOWN, ALONG N2 TO THE AMALINDA OFF-RAMP IN EAST LONDON, PROCEED ALONG THE OFF-RAMP TO THE STOP STREET, TURN RIGHT INTO VOORTREKKER ROAD AND PROCEED ALONG VOORTREKKER road WHICH BECOMES AMALINDA MAIN ROAD TO THE FRERE HOSPITAL, TURN RIGHT INTO LENNOX ROAD AND PROCEED TO THE 4 WAY STOP AT THE ORIENTAL PLAZA, PROCEED ALONG MILNER ROAD TO THE STOP STREET, TURN RIGHT INTO ST. JOHN'S ROAD TO THE ROBOT, THEN TURN LEFT INTO NORTH WEST EXPRESS WAY, PROCEED ALONG NORTH WEST EXPRESS WAY WHICH BECOMES BUFFALO STREET, TURN INTO EAST LONDON TAXI CITY RANK AND RETURN. E98 KHAYELITSHA - UMTATA _____ FROM THE TAXI RANK AT THE TREK GARAGE IN LANSDOWNE ROAD KHAYELITSHA, LEFT INTO MEW WAY, LEFT ONTO R300, ONTO N1, ALONG N1 TO BEAUFORT WEST, INTO DONKIN STREET, RIGHT INTO VOORTREKKER STREET, INTO R61, ALONG R61 TO ABERDEEN, LEFT ONTO R57 TO GRAAFF REINET, THEN ALONG THE R61 TO QUEENSTOWN, RIGHT INTO ROBERTSON ROAD, RIGHT INTO CALDERWOOD STREET TO TAXI RANK IN CALDERWOOD STREET QUEENSTOWN, INTO R61 TO TAXI RANK IN UMTATA AND RETURN ALONG THE SAME ROUTE. 060 KHAYELITSHA - MDANTSANE _____ FROM KHAYELITSHA LEFT INTO MEW WAY, LEFT ONTO R300, RIGHT ONTO N1 ALONG Ν1 TO BEAUFORT WEST RIGHT ONTO R61 TO ABERDEEN, RIGHT ONTO R63 TO KEISKAMMAHOEK, PROCEED ALONG R352 TO TANDALA, LEFT ONTO N2 TO KING WILLIAMS TOWN, RIGHT INTO WELLINGTON STREET TO TAXI RANK IN KING WILLIAMS TOWN, MDANTSANE AND RETURN THE SAME ROUTE. 061 KHAYELITSHA - MDANTSANE _____ FROM KHAYELITSHA LEFT INTO MEW WAY, RIGHT ONTO N2, PAST SOMERSET WEST, GRABOUW, CALEDON, SWELLENDAM, RIVERSDALE, GEORGE, KNYSNA, HUMANSDORP, PORT ELIZABETH, GRAHAMSTOWN TO FISH RIVER NEAR PEDDIE AND RAY TO KING WILLIAMS TOWN MDANTSANE AND RETURN THE SAME ROUTE. E97 KHAYELITSHA - MDANTSANE _____ FROM TAXI RANK AT THE TREK GARAGE IN KHAYELITSHA, INTO LANSDOWNE ROAD, LEFT INTO MEW WAY, RIGHT ONTO N2, ALONG N2 TO PORT ELIZABETH, INTO R72, ALONG R72 TO TAXI RANK IN MDANTSANE AND RETURN ALONG THE SAME ROUTE SUBJECT TO THE CONDITION THAT ON THE FORWARD JOURNEY NO PASSENGERS ARE PICKED -UP AFTER LEAVING KHAYELITSHA AND ON THE RETURN JOURNEY NO PASSENGERS ARE DROPPED-OFF BEFORE REACHING KHAYELITSHA. M51 KHAYELITSHA - MATATIELE FROM TAXI RANK AT THE TREK GARAGE IN LANSDOWNE ROAD KHAYELITSHA, LEFT INTO

MEW-WAY, LEFT ONTO R300, ONTO N1 ALONG N1 TO BEAUFORT WEST, INTO DONKIN

STREET, RIGHT INTO VOORTREKKER STREET, INTO R61 TO ABERDEEN, LEFT ONTO R57 TO GRAAF REINET, LEFT ONTO N10 TO MIDDELBURG, LEFT ONTO R58 TO STEYNSBURG, MOLTENO, DORDRECHT, ELLIOT, INDWE, MACLAER, MOUNT FLETCHER STRAIGHT TO MATATIELE AND RETURN THE SAME ROUTE. E20 KHAYELITSHA - TSOLO ------FROM TAXI RANK AT THE TREK GARAGE KHAYELITSHA, INTO LANSDOWNE ROAD, LEFT INTO MEW WAY, LEFT ONTO N2, ALONG N2, LEFT ONTO R300 TOWARDS N1, ONTO N1, ALONG N1 TO RICHMOND, RIGHT ONTO R398, ALONG R398 TO MIDDELBURG, ONTO R56, ALONG R56 TO INDWE, RIGHT ONTO R396, ALONG R396 TO TAXI RANK AT TSOLO AND RETURN ALONG THE SAME ROUTE. F61 KHAYELITSHA - TELLE BRIDGE ------FROM TAXI RANK AT TREK GARAGE IN LANSDOWNE ROAD KHAYELITSHA, LEFT INTO MEW WAY, LEFT ONTO N2, ALONG N2 TO R300, ONTO R300 TO N1, ONTO N1 TO COLESBERG, RIGHT ONTO R58 TO LADY GREY, RIGHT ONTO R393 TO STERKSPRUIT ONTO PALMIET AΤ TELLE BRIDGE AND RETURN ALONG THE SAME ROUTE. KHAYELITSHA - EAST LONDON _____ FROM KHAYELITSHA, LEFT ONTO R300, ONTO N1, ALONG N1, TO BEAUFORT WEST, RIGHT INTO R61 TOWARDS GRAAF REINET, PEASTON, THROUGH JANSENVILLE, SOMERSET, BISHO, MDANTSANE, EAST LONDON AND RETURN THE SAME ROUTE. KHAYELITSHA - JOHNANNESBURG _____ FROM KHAYELITSHA INTO MEW WAY, RIGHT INTO N2 LEFT TO R300 ONTO N1 ALONG Ν1 TO LAINGSBURG, BEAUFORT WEST STRAIGHT INTO N1, THREE SISTER, TURN LEFT N12 VICTORIA WEST BRITSTOWN, HOPE TOWN, BLOEMHOF, KIMBERLEY, WARRENTON, HOPSTAD, VENTERSDORP, POTCHEFSTROOM, JOHANNESBURG AND RETURN. OP.8246296. (2) DONDASHE VELILE V ID NO 6311115786084. (3) DISTRICT: WYNBERG. POSTAL ADDRESS: H477 MATHETHA, KHAYELITSHA, 7784 C/O CODETA -KHAYELITSHA CODETA KUWAIT RANK; SOLOMON, TSHUKU AVE; TRUST FUND OFFICE, SITE C; KHAYELITSHA, 7784. (4) ADDITIONAL AUTHORITY, PERMIT NO. 1527214/3 FROM DONDASHE VELILE V (15 X PASSENGERS, DISTRICT: WYNBERG). (5) 1 X 15 PASSENGERS. (6) THE CONVEYANCE OF TAXI PASSENGERS. (7) AUTHORITY: Permit No. 1527214/3 473 - KHAYELITSHA - SEA POINT ------FROM TAXI RANK AT SITE C KHAYELITSHA, LEFT INTO LANSDOWNE ROAD TOWARDS MEW WAY, LEFT AT TRAFFIC SIGNAL AT MEW WAY, LEFT ONTO N2, PROCEED ALONG N2 WHICH BECOMES SETTLERS WAY, ALONG SETTLERS WAY, EASTERN BOULEVARD, INTO TABLE BAY BOULEVARD, RIGHT INTO WESTERN BOULEVARD, ALONG WESTERN BOULEVARD, LEFT INTO ASHSTEAD ROAD, RIGHT INTO MAIN ROAD TO REGENT STREET, RIGHT INTO QUEENS ROAD SEA POINT AND RETURN AS FOLLOWS: INTO REGENT STREET, INTO MAIN ROAD, ALONG MAIN ROAD WHICH BECOMES SOMERSET ROAD, LEFT INTO BUITENGRACHT STREET, RIGHT INTO HANS STRIJDOM AVE, LEFT INTO HEERENGRACHT, RIGHT INTO HERTZOG BOULEVARD, RIGHT INTO OSWALD PIROW STREET, RIGHT INTO TOP DECK CAPE TOWN

RAILWAY STATION, LEFT INTO OSWALD PIROW STREET, RIGHT INTO EASTERN BOULEVARD, SETTLERS WAY, N2, MEW WAY, LANSDOWNE ROAD TO SITE C KHAYELITSHA SUBJECT TO THE CONDITION THAT PASSENGERS ARE NOT PICKED UP IN SEA POINT AND SUBJECT FURTHER TO THE CONDITION THAT PASSENGERS ARE ONLY PICKED UP AT TOP DECK CAPE TOWN RAILWAY STATION ON THE RETURN JOURNEY AND SUBJECT ΤO THE CONDITION THAT NO PASSENGERS ARE SET DOWN OR PICKED UP ON WESTERN BOULEVARD. 607 KHAYELITSHA - CAPE TOWN _____ FROM TAXI RANK AT SITE C, KHAYELITSHA, RIGHT INTO HOZA STREET, LEFT INTO LANSDOWNE ROAD TOWARDS MEW WAY, LEFT AT TRAFFIC SIGNAL AT MEW WAY, LEFT ONTO N2, PROCEED ALONG N2 WHICH BECOMES SETTLERS WAY, ALONG SETTLERS WAY, INTO EASTERN BOULEVARD, LEFT INTO OSWALD PIROW STREET, RIGHT INTO TOP DECK CAPE TOWN RAILWAY STATION CAPE TOWN AND RETURN ALONG THE SAME ROUTE SUBJECT TO THE CONDITION THAT ON THE FORWARD JOURNEY NO PASSENGERS ARE PICKED-UP OR SET DOWN AFTER THE VEHICLE HAS LEFT KHAYELITSHA AND ONLY DROPPED-OFF AT TOP DECK CAPE TOWN RAILWAY STATION AND ON THE RETURN JOURNEY NO PASSENGERS BE PICKED-UP AFTER LEAVING TOP DECK CAPE TOWN RAILWAY STATION AND ONLY DROPPED-OFF AFTER REACHING KHAYELITSHA. D27 KHAYELITSHA - SEA POINT _____ FROM TAXI RANK AT SITE C KHAYELITSHA, LEFT INTO LANSDOWNE ROAD, LEFT INTO MEW WAY, LEFT ONTO N2, PROCEED ALONG N2 WHICH BECOMES SETTLERS WAY, ALONG SETTLERS WAY, INTO EASTERN BOULEVARD, INTO TABLE BAY BOULEVARD, INTO BUITENGRACHT STREET, RIGHT INTO SOMERSET ROAD, ALONG MAIN ROAD, INTO REGENT STREET SEA POINT AND RETURN AS FOLLOWS: INTO REGENT STREET, INTO MAIN ROAD, INTO SOMERSET ROAD, LEFT INTO BUITENGRACHT STREET, RIGHT INTO HANS STRIJDOM AVENUE, LEFT INTO HEERENGRACHT ROAD, RIGHT INTO HERTZOG BOULEVARD, RIGHT INTO OSWALD PIROW STREET, RIGHT INTO TOP DECK CAPE TOWN RAILWAY STATION CAPE TOWN, LEFT INTO OSWALD PIROW STREET, RIGHT INTO EASTERN BOULEVARD, INTO SETTLERS WAY, INTO MEW WAY, INTO LANSDOWNE ROAD TO TAXI RANK AT SITE C KHAYELITSHA SUBJECT TO THE FOLLOWING CONDITIONS: 1) THAT PASSENGERS ARE NOT PICKED UP IN SEA POINT, 2) SUBJECT TO THE CONDITION THAT PASSENGERS ARE ONLY PICKED UP AT TOP DECK CAPE TOWN RAILWAY STATION ON THE RETURN JOURNEY AND 3) SUBJECT TO THE CONDITION THAT NO PASSENGERS ARE SET DOWN OR PICKED-UP ON WESTERN BOULEVARD. LOCAL AUTHORITY REQUIREMENTS: _____ THE AUTHORISED VEHICLE, WHILST IN A PUBLIC TRANSPORT FACILITY, INCLUDING Α HOLDING AREA THAT IS PROVIDED FOR IT BY THE CITY OF CAPE TOWN, IS OPERATED IN ACCORDANCE WITH ANY MANAGEMENT PROCEDURES, AND/OR REGULATIONS THAT THE CITY HAS PUT IN PLACE AT THAT FACILITY. THE LICENCE HOLDER REMAINING A REGISTERED MEMBER OF THE TAXI ASSOCIATION OF WHICH HE OR SHE WAS A MEMBER AT THE DATE OF THE APPLICATION FOR THIS LICENCE.

IN THE EVENT OF THE APPLICANT LEAVING HIS/HER ASSOCIATION OF WHICH HE/SHE WAS A MEMBER AT THE TIME OF GRANTING OF THIS OPERATING LICENCE, THE APPLICANT SHALL FORFEIT HIS/HER OPERATING LICENCE. ADDITIONAL AUTHORITY _____ L80 KHAYELITSHA - WILLOWVALE FROM TAXI RANK AT THE TREK GARAGE IN LANSDOWNE ROAD KHAYELITSHA, LEFT TNTO MEW WAY, LEFT ONTO R300, ONTO N1 ALONG N1 TO BEAUFORT WEST, INTO DONKIN STREET, RIGHT INTO VOORTREKKER STREET, INTO R61, ALONG R61 TO ABERDEEN, LEFT ONTO R57 TO GRAAFF REINET, THEN ALONG THE R61 TO QUEENSTOWN, COFIMVABA, TSOMO, NGQAMAKHWE, BUTTERWORTH, IDUTYWA STRAIGHT TO WILLOWVALE AND RETURN. 537 KHAYELITSHA - EAST LONDON FROM THE TREK GARAGE IN LANSDOWNE ROAD KHAYELITSHA, LEFT INTO MEW WAY, LEFT ONTO N2, LEFT ONTO R300, ONTO N1, ALONG N1 UNTIL BEAUFORT WEST, RIGHT TNTO R61, ALONG R61 TOWARDS GRAAFF REINETTE, TURN RIGHT TO PORT ELIZABETH, THROUGH JANSENVILLE, SOMERSET EAST, ADELAIDE, FORT BEAUFORT, MADALA, ALICE, KING WILLIAMS TOWN TO EAST LONDON AND RETURN ALONG THE SAME ROUTE. C38 KHAYELITSHA - QUEENSTOWN _____ FROM THE TAXI RANK AT THE TREK GARAGE IN LANSDOWNE ROAD KHAYELITSHA, LEFT INTO MEW WAY, LEFT ONTO R300, ONTO N1, ALONG N1 TO BEAUFORT WEST, INTO DONKIN STREET, RIGHT INTO VOORTREKKER STREET, INTO R61, ALONG R61 TO ABERDEEN, LEFT ONTO R57 TO GRAAFF REINET, THEN ALONG THE R61 TO QUEENSTOWN, RIGHT INTO ROBERTSON ROAD, RIGHT INTO CALDERWOOD STREET TO TAXI RANK IN CALDERWOOD STREET QUEENSTOWN AND RETURN ALONG THE SAME ROUTE. F55 KHAYELITSHA - KING WILLIAMSTOWN _____ FROM TAXI RANK AT THE TREK GARAGE IN KHAYELITSHA, INTO LANSDOWNE ROAD, LEFT INTO MEW WAY, RIGHT ONTO N2, ALONG N2 TO KING WILLIAMSTOWN AND RETURN ALONG THE SAME ROUTE. L79 KHAYELITSHA - LADY FRERE _____ FROM TAXI RANK AT THE TREK GARAGE IN LANSDOWNE ROAD KHAYELITSHA, LEFT TNTO MEW WAY, LEFT ONTO R300, ONTO N1 ALONG N1 TO BEAUFORT WEST INTO DONKIN STREET, RIGHT INTO VOORTREKKER STREET, INTO R61, ALONG R61 TO ABERDEEN, LEFT ONTO R57 TO GRAAF REINET, THEN ALONG THE R61 TO QUEENSTOWN, STRAIGHT TO LADY FRERE AND RETURN THE SAME ROUTE. E9 KHAYELITSHA - EAST LONDON _____ FROM TAXI RANK AT THE TREK GARAGE IN KHAYELITSHA, INTO LANSDOWNE ROAD, LEFT INTO MEW WAY, RIGHT ONTO N2, ALONG N2 TO KING WILLIAMSTOWN, ALONG N2 TO THE AMALINDA OFF-RAMP IN EAST LONDON, PROCEED ALONG THE OFF-RAMP TO THE STOP STREET, TURN RIGHT INTO VOORTREKKER ROAD AND PROCEED ALONG VOORTREKKER ROAD

No. 35418 143

WHICH BECOMES AMALINDA MAIN ROAD TO THE FRERE HOSPITAL, TURN RIGHT INTO LENNOX ROAD AND PROCEED TO THE 4 WAY STOP AT THE ORIENTAL PLAZA, PROCEED ALONG MILNER ROAD TO THE STOP STREET, TURN RIGHT INTO ST. JOHN'S ROAD TO THE ROBOT, THEN TURN LEFT INTO NORTH WEST EXPRESS WAY, PROCEED ALONG NORTH WEST EXPRESS WAY WHICH BECOMES BUFFALO STREET, TURN INTO EAST LONDON TAXI CITY RANK AND RETURN. E98 KHAYELITSHA - UMTATA _____ FROM THE TAXI RANK AT THE TREK GARAGE IN LANSDOWNE ROAD KHAYELITSHA, LEFT INTO MEW WAY, LEFT ONTO R300, ONTO N1, ALONG N1 TO BEAUFORT WEST, INTO DONKIN STREET, RIGHT INTO VOORTREKKER STREET, INTO R61, ALONG R61 TO ABERDEEN, LEFT ONTO R57 TO GRAAFF REINET, THEN ALONG THE R61 TO QUEENSTOWN, RIGHT INTO ROBERTSON ROAD, RIGHT INTO CALDERWOOD STREET TO TAXI RANK IN CALDERWOOD STREET OUEENSTOWN, INTO R61 TO TAXI RANK IN UMTATA AND RETURN ALONG THE SAME ROUTE. 060 KHAYELITSHA - MDANTSANE _____ FROM KHAYELITSHA LEFT INTO MEW WAY, LEFT ONTO R300, RIGHT ONTO N1 ALONG N1 TO BEAUFORT WEST RIGHT ONTO R61 TO ABERDEEN, RIGHT ONTO R63 TO KEISKAMMAHOEK, PROCEED ALONG R352 TO TANDALA, LEFT ONTO N2 TO KING WILLIAMS TOWN, RIGHT INTO WELLINGTON STREET TO TAXI RANK IN KING WILLIAMS TOWN, MDANTSANE AND RETURN THE SAME ROUTE. 061 KHAYELITSHA - MDANTSANE _____ FROM KHAYELITSHA LEFT INTO MEW WAY, RIGHT ONTO N2, PAST SOMERSET WEST, GRABOUW, CALEDON, SWELLENDAM, RIVERSDALE, GEORGE, KNYSNA, HUMANSDORP, PORT ELIZABETH, GRAHAMSTOWN TO FISH RIVER NEAR PEDDIE AND RAY TO KING WILLIAMS TOWN MDANTSANE AND RETURN THE SAME ROUTE. E97 KHAYELITSHA - MDANTSANE _____ FROM TAXI RANK AT THE TREK GARAGE IN KHAYELITSHA, INTO LANSDOWNE ROAD, LEFT INTO MEW WAY, RIGHT ONTO N2, ALONG N2 TO PORT ELIZABETH, INTO R72, ALONG R72 TO TAXI RANK IN MDANTSANE AND RETURN ALONG THE SAME ROUTE SUBJECT TO THE CONDITION THAT ON THE FORWARD JOURNEY NO PASSENGERS ARE PICKED -UP AFTER LEAVING KHAYELITSHA AND ON THE RETURN JOURNEY NO PASSENGERS ARE DROPPED-OFF BEFORE REACHING KHAYELITSHA. M51 KHAYELITSHA - MATATIELE _____ FROM TAXI RANK AT THE TREK GARAGE IN LANSDOWNE ROAD KHAYELITSHA, LEFT TNTO MEW-WAY, LEFT ONTO R300, ONTO N1 ALONG N1 TO BEAUFORT WEST, INTO DONKIN STREET, RIGHT INTO VOORTREKKER STREET, INTO R61 TO ABERDEEN, LEFT ONTO R57 TO GRAAF REINET, LEFT ONTO N10 TO MIDDELBURG, LEFT ONTO R58 TO STEYNSBURG, MOLTENO, DORDRECHT, ELLIOT, INDWE, MACLAER, MOUNT FLETCHER STRAIGHT TO MATATIELE AND RETURN THE SAME ROUTE. E20 KHAYELITSHA - TSOLO ------FROM TAXI RANK AT THE TREK GARAGE KHAYELITSHA, INTO LANSDOWNE ROAD, LEFT INTO MEW WAY, LEFT ONTO N2, ALONG N2, LEFT ONTO R300 TOWARDS N1, ONTO N1,

ALONG N1 TO RICHMOND, RIGHT ONTO R398, ALONG R398 TO MIDDELBURG, ONTO R56, ALONG R56 TO INDWE, RIGHT ONTO R396, ALONG R396 TO TAXI RANK AT TSOLO AND RETURN ALONG THE SAME ROUTE. F61 KHAYELITSHA - TELLE BRIDGE FROM TAXI RANK AT TREK GARAGE IN LANSDOWNE ROAD KHAYELITSHA, LEFT INTO MEW WAY, LEFT ONTO N2, ALONG N2 TO R300, ONTO R300 TO N1, ONTO N1 TO COLESBERG, RIGHT ONTO R58 TO LADY GREY, RIGHT ONTO R393 TO STERKSPRUIT ONTO PALMIET AΤ TELLE BRIDGE AND RETURN ALONG THE SAME ROUTE. KHAYELITSHA - EAST LONDON _____ FROM KHAYELITSHA, LEFT ONTO R300, ONTO N1, ALONG N1, TO BEAUFORT WEST, RIGHT INTO R61 TOWARDS GRAAF REINET, PEASTON, THROUGH JANSENVILLE, SOMERSET, BISHO, MDANTSANE, EAST LONDON AND RETURN THE SAME ROUTE. KHAYELITSHA - JOHNANNESBURG _____ FROM KHAYELITSHA INTO MEW WAY, RIGHT INTO N2 LEFT TO R300 ONTO N1 ALONG N1 TO LAINGSBURG, BEAUFORT WEST STRAIGHT INTO N1, THREE SISTER, TURN LEFT N12 VICTORIA WEST BRITSTOWN, HOPE TOWN, BLOEMHOF, KIMBERLEY, WARRENTON, HOPSTAD, VENTERSDORP, POTCHEFSTROOM, JOHANNESBURG AND RETURN. OP.8246298. (2) HANJANA JOSEPH BONGANI JB ID NO 6408086009080. (3) DISTRICT: WYNBERG. POSTAL ADDRESS: 55790 MVUNDLA STR, KUYASA, KHAYELISHA, 7784 C/O CODETA - KHAYELITSHA CODETA KUWAIT RANK; SOLOMON, TSHUKU AVE; TRUST FUND OFFICE, SITE C; KHAYELITSHA, 7784. (4) ADDITIONAL AUTHORITY, PERMIT NO. 1535676/5 FROM HANJANA JOSEPH BONGANI JB (14 X PASSENGERS, DISTRICT: WYNBERG). (5) 1 X 14 PASSENGERS. (6) THE CONVEYANCE OF TAXI PASSENGERS. (7) AUTHORITY: Permit No. 1535676/5 473 - KHAYELITSHA - SEA POINT _____ FROM TAXI RANK AT SITE C KHAYELITSHA, LEFT INTO LANSDOWNE ROAD TOWARDS MEW WAY, LEFT AT TRAFFIC SIGNAL AT MEW WAY, LEFT ONTO N2, PROCEED ALONG N2 WHICH BECOMES SETTLERS WAY, ALONG SETTLERS WAY, EASTERN BOULEVARD, INTO TABLE BAY BOULEVARD, RIGHT INTO WESTERN BOULEVARD, ALONG WESTERN BOULEVARD, LEFT INTO ASHSTEAD ROAD, RIGHT INTO MAIN ROAD TO REGENT STREET, RIGHT INTO QUEENS ROAD SEA POINT AND RETURN AS FOLLOWS: INTO REGENT STREET, INTO MAIN ROAD, ALONG MAIN ROAD WHICH BECOMES SOMERSET ROAD, LEFT INTO BUITENGRACHT STREET, RIGHT INTO HANS STRIJDOM AVENUE, LEFT INTO HEERENGRACHT, RIGHT INTO HERTZOG BOULEVARD, RIGHT INTO OSWALD PIROW STREET, RIGHT INTO TOP DECK, CAPE TOWN RAILWAY STATION, LEFT INTO OSWALD PIROW STREET, RIGHT INTO EASTERN BOULEVARD, SETTLERS WAY, N2, MEW WAY, LANSDOWNE ROAD TO SITE C, KHAYELITSHA SUBJECT TO THE FOLLOWING CONDITION: 1) THAT PASSENGERS ARE NOT PICKED UP IN SEA POINT, 2) SUBJECT TO THE CONDITION THAT PASSENGERS ARE ONLY PICKED UP AT TOP DECK CAPE TOWN RAILWAY STATION ON THE RETURN JOURNEY AND 3) SUBJECT TO THE CONDITION THAT NO PASSENGERS ARE SET DOWN OR PICKED-UP ON

WESTERN BOULEVARD. 607 - KHAYELITSHA - CAPE TOWN _____ FROM TAXI RANK AT SITE C, KHAYELITSHA, RIGHT INTO HOZA STREET, LEFT INTO LANSDOWNE ROAD TOWARDS MEW WAY, LEFT AT TRAFFIC SIGNAL AT MEW WAY, LEFT ONTO N2, PROCEED ALONG N2 WHICH BECOMES SETTLERS WAY, ALONG SETTLERS WAY, INTO EASTERN BOULEVARD, LEFT INTO OSWALD PIROW STREET, RIGHT INTO TOP DECK, CAPE TOWN RAILWAY STATION, CAPE TOWN AND RETURN ALONG THE SAME ROUTE SUBJECT TO THE CONDITION THAT ON THE FORWARD JOURNEY NO PASSENGERS ARE PICKED-UP OR SET DOWN AFTER THE VEHICLE HAS LEFT KHAYELITSHA AND ONLY DROPPED-OFF AT TOP DECK CAPE TOWN RAILWAY STATION AND ON THE RETURN JOURNEY NO PASSENGERS BE PICKED UP AFTER LEACING TOP DECK CAPE TOWN RAILWAY STATION AND ONLY DROPPED-OFF AFTER REACHING KHAYELITSHA. D27 KHAYELITSHA - SEA POINT _____ FROM TAXI RANK AT SITE C, KHAYELITSHA, LEFT INTO LANSDOWNE ROAD, LEFT INTO MEW WAY, LEFT ONTO N2, PROCEED ALONG N2 WHICH BECOMES SETTLERS WAY, ALONG SETTLERS WAY, INTO EASTERN BOULEVARD, INTO TABLE BAY BOULEVARD, INTO BUITENGRACHT STREET, RIGHT INTO SOMERSET ROAD, ALONG MAIN ROAD, INTO REGENT STREET, SEA POINT AND RETURN AS FOLLOWS: INTO REGENT STREET, INTO MAIN ROAD, INTO SOMERSET ROAD, LEFT INTO BUITENGRACHT STREET, RIGHT INTO HANS STRIJDOM AVENUE, LEFT INTO HEERENGRACHT ROAD, RIGHT INTO HERTZOG BOULEVARD, RIGHT INTO OSWALD PIROW STREET, RIGHT INTO TOP DECK, CAPE TOWN RAILWAY STATION, CAPE TOWN, LEFT INTO OSWALD PIROW STREET, RIGHT INTO EASTERN BOULEVARD, INTO SETTLERS WAY, INTO MEW WAY, INTO LANSDOWNE ROAD TO TAXI RANK AT SITE C, KHAYELITSHA SUBJECT TO THE FOLLOWING CONDITIONS: (1) THAT PASSENGERS ARE NOT PICKED UP IN SEA POINT; (2) SUBJECT TO THE CONDITION THAT PASSENGERS ARE ONLY PICKED UP AT TOP DECK, CAPE TOWN RAILWAY STATION ON THE RETURN JOURNEY AND (3) SUBJECT TO THE CONDITION THAT NO PASSENGERS ARE SET DOWN OR PICKED UP ON WESTERN BOULEVARD. E79 KUWAIT - HARARE _____ FROM TAXI RANK IN SITE CKUWAIT, LEFT INTO SOLOMON TSHUKU STREET, LEFT INTO MAPHONGWANA AVENUE, RIGHT INTO LANSDOWNE ROAD, INTO LUZUKO AND DRIFTSAND, INTO OLD FAURE ROAD, BACK INTO LANSDOWNE ROAD, RIGHT INTO MEW WAY, LEFT INTO PAMA ROAD, RIGHT INTO KUSASA ROAD, RIGHT INTO MAKABENI ROAD LEFT INTO SPINE ROAD, LEFT INTO NTLAZANE ROAD, RIGHT INTO STEVE BIKO ROAD, LEFT INTO BUKWAYO ROAD, RIGHT INTO NCUMO ROAD, RIGHT INTO FUNZA STREET, INTO KUYASA INTO WALTER SISULU ROAD, INTO MAKAYA OSCAR MPETHA INTO TAMBO ROAD INTO BATANDWA NDONDO ROAD TO HARARE AND RETURN ALONG THE SAME ROUTE. E80 KUWAIT - MAKAZA ******* FROM TAXI RANK IN SITE C KUWAIT, LEFT INTO SOLOMON TSHUKU STREET, LEFT TNTO MAPHONGWANA AVENUE, RIGHT INTO LANSDOWNE ROAD, INTO LUZUKO AND DRIFTSAND, INTO OLD FAURE ROAD, BACK INTO LANSDOWNE ROAD, RIGHT INTO MEW WAY, LEFT INTO PAMA ROAD, RIGHT INTO KUSANA ROAD, RIGHT INTO MAKABENI ROAD. LEFT INTO SPINE ROAD, INTO LWANDLE DRIVE, INTO ALBERTINA SISULU, INTO MONGEZI ROAD, INTO LAWULO, RIGHT INTO LANSDOWNE ROAD, INTO TUTU AVE, RIGHT INTO LINDELA ROAD TO MAKAZA AND RETURN ALONG THE SAME ROUTE. E81 KUWAIT - MACASSAR FROM TAXI RANK IN SITE C KUWAIT, RIGHT INTO SOLOMON TSHUKU STREET, LEFT ΙN LANSDOWNE ROAD, RIGHT INTO MEW WAY, LEFT INTO PAMA ROAD, LEFT INTO BONGA DRIVE (M45), INTO SULANI DRIVE, INTO NYATHI AVE, INTO LANSDOWNE ROAD, RIGHT INTO FUKUTHA ROAD, INTO CEKECHA ROAD TO MACASSAR AND RETURN ALONG THE SAME ROUTE. ADDITIONAL AUTHORITY _____ E98-KHAYELITSHA - UMTATA _____ FROM THE TAXI RANK AT THE TREK GARAGE IN LANSDOWNE ROAD KHAYELITSHA, LEFT INTO MEW WAY, LEFT ONTO R300, ONTO N1, ALONG N1 TO BEAUFORT WEST, INTO DONKIN STREET, RIGHT INTO VOORTREKKER STREET, INTO R61, ALONG R61 TO ABERDEEN, LEFT ONTO R57 TO GRAAFF REINET, THEN ALONG THE R61 TO QUEENSTOWN, RIGHT INTO ROBERTSON ROAD, RIGHT INTO CALDERWOOD STREET TO TAXI RANK IN CALDERWOOD STREET OUEENSTOWN, INTO R61 TO TAXI RANK IN UMTATA AND RETURN ALONG THE SAME ROUTE. 060-KHAYELITSHA - MDANTSANE _____ FROM KHAYELITSHA LEFT INTO MEW WAY, LEFT ONTO R300, RIGHT ONTO N1 ALONG Ν1 TO BEAUFORT WEST RIGHT ONTO R61 TO ABERDEEN, RIGHT ONTO R63 TO KEISKAMMAHOEK, PROCEED ALONG R352 TO TANDALA, LEFT ONTO N2 TO KING WILLIAMS TOWN, RIGHT INTO WELLINGTON STREET TO TAXI RANK IN KING WILLIAMS TOWN, MDANTSANE AND RETURN THE SAME ROUTE. 061-KHAYELITSHA - MDANTSANE _____ FROM KHAYELITSHA LEFT INTO MEW WAY, RIGHT ONTO N2, PAST SOMERSET WEST, GRABOUW, CALEDON, SWELLENDAM, RIVERSDALE, GEORGE, KNYSNA, HUMANSDORP, PORT ELIZABETH, GRAHAMSTOWN TO FISH RIVER NEAR PEDDIE AND RAY TO KING WILLIAMS TOWN MDANTSANE AND RETURN THE SAME ROUTE. E97-KHAYELITSHA - MDANTSANE _____ FROM TAXI RANK AT THE TREK GARAGE IN KHAYELITSHA, INTO LANSDOWNE ROAD, LEFT INTO MEW WAY, RIGHT ONTO N2, ALONG N2 TO PORT ELIZABETH, INTO R72, ALONG R72 TO TAXI RANK IN MDANTSANE AND RETURN ALONG THE SAME ROUTE SUBJECT TO THE CONDITION THAT ON THE FORWARD JOURNEY NO PASSENGERS ARE PICKED -UP AFTER LEAVING KHAYELITSHA AND ON THE RETURN JOURNEY NO PASSENGERS ARE DROPPED-OFF BEFORE REACHING KHAYELITSHA. M51-KHAYELITSHA - MATATIELE _____ FROM TAXI RANK AT THE TREK GARAGE IN LANSDOWNE ROAD KHAYELITSHA, LEFT TNTO MEW-WAY, LEFT ONTO R300, ONTO N1 ALONG N1 TO BEAUFORT WEST, INTO DONKIN

STREET, RIGHT INTO VOORTREKKER STREET, INTO R61 TO ABERDEEN, LEFT ONTO R57 TO GRAAF REINET, LEFT ONTO N10 TO MIDDELBURG, LEFT ONTO R58 TO STEYNSBURG, MOLTENO, DORDRECHT, ELLIOT, INDWE, MACLAER, MOUNT FLETCHER STRAIGHT TO MATATIELE AND RETURN THE SAME ROUTE. E20-KHAYELITSHA - TSOLO _____ FROM TAXI RANK AT THE TREK GARAGE KHAYELITSHA, INTO LANSDOWNE ROAD, LEFT INTO MEW WAY, LEFT ONTO N2, ALONG N2, LEFT ONTO R300 TOWARDS N1, ONTO N1, ALONG N1 TO RICHMOND, RIGHT ONTO R398, ALONG R398 TO MIDDELBURG, ONTO R56, ALONG R56 TO INDWE, RIGHT ONTO R396, ALONG R396 TO TAXI RANK AT TSOLO AND RETURN ALONG THE SAME ROUTE. F61-KHAYELITSHA - TELLE BRIDGE _____ FROM TAXI RANK AT TREK GARAGE IN LANSDOWNE ROAD KHAYELITSHA, LEFT INTO MEW WAY, LEFT ONTO N2, ALONG N2 TO R300, ONTO R300 TO N1, ONTO N1 TO COLESBERG, RIGHT ONTO R58 TO LADY GREY, RIGHT ONTO R393 TO STERKSPRUIT ONTO PALMIET AT TELLE BRIDGE AND RETURN ALONG THE SAME ROUTE. L80-KHAYELITSHA - WILLOWVALE _____ FROM TAXI RANK AT THE TREK GARAGE IN LANSDOWNE ROAD KHAYELITSHA, LEFT TNTO MEW WAY, LEFT ONTO R300, ONTO N1 ALONG N1 TO BEAUFORT WEST, INTO DONKIN STREET, RIGHT INTO VOORTREKKER STREET, INTO R61, ALONG R61 TO ABERDEEN, LEFT ONTO R57 TO GRAAFF REINET, THEN ALONG THE R61 TO QUEENSTOWN, COFIMVABA, TSOMO, NGQAMAKHWE, BUTTERWORTH, IDUTYWA STRAIGHT TO WILLOWVALE AND RETURN. 537 KHAYELITSHA - EAST LONDON _____ FROM THE TREK GARAGE IN LANSDOWNE ROAD KHAYELITSHA, LEFT INTO MEW WAY, LEFT ONTO N2, LEFT ONTO R300, ONTO N1, ALONG N1 UNTIL BEAUFORT WEST, RIGHT TNTO R61, ALONG R61 TOWARDS GRAAFF REINETTE, TURN RIGHT TO PORT ELIZABETH, THROUGH JANSENVILLE, SOMERSET EAST, ADELAIDE, FORT BEAUFORT, MADALA, ALICE, KING WILLIAMS TOWN TO EAST LONDON AND RETURN ALONG THE SAME ROUTE. C38-KHAYELITSHA - QUEENSTOWN _____ FROM THE TAXI RANK AT THE TREK GARAGE IN LANSDOWNE ROAD KHAYELITSHA, LEFT INTO MEW WAY, LEFT ONTO R300, ONTO N1, ALONG N1 TO BEAUFORT WEST, INTO DONKIN STREET, RIGHT INTO VOORTREKKER STREET, INTO R61, ALONG R61 TO ABERDEEN, LEFT ONTO R57 TO GRAAFF REINET, THEN ALONG THE R61 TO OUEENSTOWN, RIGHT INTO ROBERTSON ROAD, RIGHT INTO CALDERWOOD STREET TO TAXI RANK IN CALDERWOOD STREET QUEENSTOWN AND RETURN ALONG THE SAME ROUTE. KHAYELITSHA - EAST LONDON -------FROM KHAYELITSHA, LEFT ONTO R300, ONTO N1, ALONG N1, TO BEAUFORT WEST, RIGHT INTO R61 TOWARDS GRAAF REINET, PEASTON, THROUGH JANSENVILLE,

SOMERSET, BISHO, MDANTSANE, EAST LONDON AND RETURN THE SAME ROUTE.

F55-KHAYELITSHA - KING WILLIAMSTOWN

_____ FROM TAXI RANK AT THE TREK GARAGE IN KHAYELITSHA, INTO LANSDOWNE ROAD, LEFT INTO MEW WAY, RIGHT ONTO N2, ALONG N2 TO KING WILLIAMSTOWN AND RETURN ALONG THE SAME ROUTE. L79-KHAYELITSHA - LADY FRERE ------FROM TAXI RANK AT THE TREK GARAGE IN LANSDOWNE ROAD KHAYELITSHA, LEFT TNTO MEW WAY, LEFT ONTO R300, ONTO N1 ALONG N1 TO BEAUFORT WEST INTO DONKIN STREET, RIGHT INTO VOORTREKKER STREET, INTO R61, ALONG R61 TO ABERDEEN, LEFT ONTO R57 TO GRAAF REINET, THEN ALONG THE R61 TO QUEENSTOWN, STRAIGHT TO LADY FRERE AND RETURN THE SAME ROUTE. E9-KHAYELITSHA - EAST LONDON -------FROM TAXI RANK AT THE TREK GARAGE IN KHAYELITSHA, INTO LANSDOWNE ROAD, LEFT INTO MEW WAY, RIGHT ONTO N2, ALONG N2 TO KING WILLIAMSTOWN, ALONG N2 TO THE AMALINDA OFF-RAMP IN EAST LONDON, PROCEED ALONG THE OFF-RAMP TO THE STOP STREET, TURN RIGHT INTO VOORTREKKER ROAD AND PROCEED ALONG VOORTREKKER ROAD WHICH BECOMES AMALINDA MAIN ROAD TO THE FRERE HOSPITAL, TURN RIGHT INTO LENNOX ROAD AND PROCEED TO THE 4 WAY STOP AT THE ORIENTAL PLAZA, PROCEED ALONG MILNER ROAD TO THE STOP STREET, TURN RIGHT INTO ST. JOHN'S ROAD TO THE ROBOT, THEN TURN LEFT INTO NORT WEST EXPRESS WAY, PROCEED ALONG NORTH WEST EXPRESS WAY WHICH BECOMES BUFFALO STREET, TURN INTO EAST LONDON TAXI CITY RANK AND RETURN. KHAYELITSHA - JOHNANNESBURG ------FROM KHAYELITSHA INTO MEW WAY, RIGHT INTO N2 LEFT TO R300 ONTO N1 ALONG Ν1 TO LAINGSBURG, BEAUFORT WEST STRAIGHT INTO N1, THREE SISTER, TURN LEFT N12 VICTORIA WEST BRITSTOWN, HOPE TOWN, BLOEMHOF, KIMBERLEY, WARRENTON, HOPSTAD, VENTERSDORP, POTCHEFSTROOM, JOHANNESBURG AND RETURN. OP.8246299. (2) NTETA THANDEKILE T ID NO 4806105589085. (3) DISTRICT: WYNBERG. POSTAL ADDRESS: 1417 ZWELONKE STREET, NEW CROSS ROADS, NYANGA EAST, 7750 C/O CODETA - KHAYELITSHA CODETA KUWAIT RANK; SOLOMON, TSHUKU AVE; TRUST FUND OFFICE, SITE C; KHAYELITSHA, 7784. (4) ADDITIONAL AUTHORITY, PERMIT NO. 1785027/1 FROM NTETA THANDEKILE T (15 X PASSENGERS, DISTRICT: WYNBERG). (5) 1 X 15 PASSENGERS. (6) THE CONVEYANCE OF TAXI PASSENGERS. (7) AUTHORITY: Permit No. 1785027/1 607 KHAYELITSHA - CAPE TOWN FROM TAXI RANK AT SITE C, KHAYELITSHA, RIGHT INTO HOZA STREET, LEFT INTO LANSDOWNE ROAD TOWARDS MEW WAY, LEFT AT TRAFFIC SIGNAL AT MEW WAY, LEFT ONTO N2, PROCEED ALONG N2 WHICH BECOMES SETTLERS WAY, ALONG SETTLERS WAY, INTO EASTERN BOULEVARD, LEFT INTO OSWALD PIROW STREET, RIGHT INTO TOP DECK CAPE TOWN RAILWAY STATION CAPE TOWN AND RETURN ALONG THE SAME ROUTE SUBJT TO THE CONDITION THAT ON THE FORWARD JOURNEY NO PASSENGERS ARE PICKED UP OR SET DOWN AFTER THE VEHICLE HAS LEFT KHAYELITSHA AND ONLY DROPPED OFF AT TOP

DECK CAPE TOWN RAILWAY SATATION AND ON THE RETURN JOURNEY NO PASSENGERS PICKED UP AFTER LEAVING TOP DECK CAPE TOWN RAILWAY STATION AND ONLY DROPPED OFF AFTER REACHING E79 KUWAIT-HARARE _____ FROM TAXI RANK IN SITE C KUWAIT, LEFT INTO SOLOMON TSHUKU STREET, LEFT TNTO MAPHONGWANA AVE, RIGHT INTO LANSDOWNE ROAD, INTO LUZUKO AND DRIFTSAND, TNTO OLD FAURE ROAD, BACK INTO LANSDOWNE ROAD, RIGHT INTO MEW WAY, LEFT INTO PAMA ROAD, RIGHT INTO KUSANA ROAD, RIGHT INTO MAKABENI ROAD, LEFT INTO SPINE ROAD, LEFT INTO NTLAZANE ROAD, RIGHT INTO STEVE BIKO ROAD, LEFT INTO BUKWAYO ROAD, RIGHT INTO NCUMO ROAD, RIGHT INTO FUNZA STREET, INTO KUYASA, INTO WALTER SISULU ROAD, INTO MAKAYA OSCAR MPETHA, INTO TAMBO ROAD, INTO BATANDWA NDONDO ROAD TO HARARE AND RETURN ALONG THE SAME ROUTE. E80 KUWAIT-MAKAYA FROM TAXI RANK IN SITE C KUWAIT, LEFT INTO SOLOMON TSHUKU STREET, LEFT INTO MAPHONGWANA AVE, RIGHT INTO LANSDOWNE ROAD, INTO LUZUKO AND DRIFTSAND, INTO OLD FAURE ROAD, BACK INTO LANSDOWNE ROAD, RIGHT INTO MEW WAY, LEFT INTO PAMA ROAD, RIGHT INTO KUSANA ROAD, RIGHT INTO MAKABENI ROAD, LEFT INTO SPINE ROAD, INTO LWANDLE DRIVE, INTO ALBERTINA SISULU, INTO MONGEZI ROAD, INTO LAWULO, RIGHT INTO LANSDOWNE ROAD, INTO TUTUAVE, RIGHT INTO LINDELA ROAD TO MAKAZA AND RETURN ALONG THE SAME ROUTE. E81 KUWAIT-MACASSAR ------FROM TAXI RANK IN SITE C KUWAIT, RIGHT INTO SOLOMON TSHUKU STREET, LEFT INTO LANSDOWNE ROAD, RIGHT INTOMEW WAY, LEFT INTO PAMA ROAD, LEFT INTO BONGA DRIVE (M45), INTO SULANI DRIVE, INTO NYATHI AVE, INTO LANSDOWNE ROAD, RIGHT INTO FUKUTHA ROAD, INTO CEKECHA ROAD TO MACASSAR AND RETURN ALONG THE SAME ROUTE. ADDITIONAL AUTHORITY L80 KHAYELITSHA - WILLOWVALE _____ FROM TAXI RANK AT THE TREK GARAGE IN LANSDOWNE ROAD KHAYELITSHA, LEFT TNTO MEW WAY, LEFT ONTO R300, ONTO N1 ALONG N1 TO BEAUFORT WEST, INTO DONKIN STREET, RIGHT INTO VOORTREKKER STREET, INTO R61, ALONG R61 TO ABERDEEN, LEFT ONTO R57 TO GRAAFF REINET, THEN ALONG THE R61 TO QUEENSTOWN, COFIMVABA, TSOMO, NGQAMAKHWE, BUTTERWORTH, IDUTYWA STRAIGHT TO WILLOWVALE AND RETURN. 537 KHAYELITSHA - EAST LONDON _____ FROM THE TREK GARAGE IN LANSDOWNE ROAD KHAYELITSHA, LEFT INTO MEW WAY, LEFT ONTO N2, LEFT ONTO R300, ONTO N1, ALONG N1 UNTIL BEAUFORT WEST, RIGHT INTO R61, ALONG R61 TOWARDS GRAAFF REINETTE, TURN RIGHT TO PORT ELIZABETH,

THROUGH JANSENVILLE, SOMERSET EAST, ADELAIDE, FORT BEAUFORT, MADALA, ALICE. KING WILLIAMS TOWN TO EAST LONDON AND RETURN ALONG THE SAME ROUTE. C38 KHAYELITSHA - QUEENSTOWN _____ FROM THE TAXI RANK AT THE TREK GARAGE IN LANSDOWNE ROAD KHAYELITSHA, LEFT INTO MEW WAY, LEFT ONTO R300, ONTO N1, ALONG N1 TO BEAUFORT WEST, INTO DONKIN STREET, RIGHT INTO VOORTREKKER STREET, INTO R61, ALONG R61 TO ABERDEEN, LEFT ONTO R57 TO GRAAFF REINET, THEN ALONG THE R61 TO OUEENSTOWN, RIGHT INTO ROBERTSON ROAD, RIGHT INTO CALDERWOOD STREET TO TAXI RANK IN CALDERWOOD STREET QUEENSTOWN AND RETURN ALONG THE SAME ROUTE. F55 KHAYELITSHA - KING WILLIAMSTOWN _____ FROM TAXI RANK AT THE TREK GARAGE IN KHAYELITSHA, INTO LANSDOWNE ROAD, LEFT INTO MEW WAY, RIGHT ONTO N2, ALONG N2 TO KING WILLIAMSTOWN AND RETURN ALONG THE SAME ROUTE. L79 KHAYELITSHA - LADY FRERE _____ FROM TAXI RANK AT THE TREK GARAGE IN LANSDOWNE ROAD KHAYELITSHA, LEFT TNTO MEW WAY, LEFT ONTO R300, ONTO N1 ALONG N1 TO BEAUFORT WEST INTO DONKIN STREET, RIGHT INTO VOORTREKKER STREET, INTO R61, ALONG R61 TO ABERDEEN, LEFT ONTO R57 TO GRAAF REINET, THEN ALONG THE R61 TO QUEENSTOWN, STRAIGHT TO LADY FRERE AND RETURN THE SAME ROUTE. E9 KHAYELITSHA - EAST LONDON _____ FROM TAXI RANK AT THE TREK GARAGE IN KHAYELITSHA, INTO LANSDOWNE ROAD, LEFT INTO MEW WAY, RIGHT ONTO N2, ALONG N2 TO KING WILLIAMSTOWN, ALONG N2 TO THE AMALINDA OFF-RAMP IN EAST LONDON, PROCEED ALONG THE OFF-RAMP TO THE STOP STREET, TURN RIGHT INTO VOORTREKKER ROAD AND PROCEED ALONG VOORTREKKER ROAD WHICH BECOMES AMALINDA MAIN ROAD TO THE FRERE HOSPITAL, TURN RIGHT INTO LENNOX ROAD AND PROCEED TO THE 4 WAY STOP AT THE ORIENTAL PLAZA, PROCEED ALONG MILNER ROAD TO THE STOP STREET, TURN RIGHT INTO ST. JOHN'S ROAD TO THE ROBOT, THEN TURN LEFT INTO NORTH WEST EXPRESS WAY, PROCEED ALONG NORTH WEST EXPRESS WAY WHICH BECOMES BUFFALO STREET, TURN INTO EAST LONDON TAXI CITY RANK AND RETURN. E98 KHAYELITSHA - UMTATA _____ FROM THE TAXI RANK AT THE TREK GARAGE IN LANSDOWNE ROAD KHAYELITSHA, LEFT INTO MEW WAY, LEFT ONTO R300, ONTO N1, ALONG N1 TO BEAUFORT WEST, INTO DONKIN STREET, RIGHT INTO VOORTREKKER STREET, INTO R61, ALONG R61 TO ABERDEEN, LEFT ONTO R57 TO GRAAFF REINET, THEN ALONG THE R61 TO QUEENSTOWN, RIGHT INTO ROBERTSON ROAD, RIGHT INTO CALDERWOOD STREET TO TAXI RANK IN CALDERWOOD STREET QUEENSTOWN, INTO R61 TO TAXI RANK IN UMTATA AND RETURN ALONG THE SAME ROUTE. 060 KHAYELITSHA - MDANTSANE _____ FROM KHAYELITSHA LEFT INTO MEW WAY, LEFT ONTO R300, RIGHT ONTO N1 ALONG Ν1

TO BEAUFORT WEST RIGHT ONTO R61 TO ABERDEEN, RIGHT ONTO R63 TO

KEISKAMMAHOEK, PROCEED ALONG R352 TO TANDALA, LEFT ONTO N2 TO KING WILLIAMS TOWN, RIGHT INTO WELLINGTON STREET TO TAXI RANK IN KING WILLIAMS TOWN, MDANTSANE AND RETURN THE SAME ROUTE. 061 KHAYELITSHA - MDANTSANE _____ FROM KHAYELITSHA LEFT INTO MEW WAY, RIGHT ONTO N2, PAST SOMERSET WEST, GRABOUW, CALEDON, SWELLENDAM, RIVERSDALE, GEORGE, KNYSNA, HUMANSDORP, PORT ELIZABETH, GRAHAMSTOWN TO FISH RIVER NEAR PEDDIE AND RAY TO KING WILLIAMS TOWN MDANTSANE AND RETURN THE SAME ROUTE. E97 KHAYELITSHA - MDANTSANE _____ FROM TAXI RANK AT THE TREK GARAGE IN KHAYELITSHA, INTO LANSDOWNE ROAD, LEFT INTO MEW WAY, RIGHT ONTO N2, ALONG N2 TO PORT ELIZABETH, INTO R72, ALONG R72 TO TAXI RANK IN MDANTSANE AND RETURN ALONG THE SAME ROUTE SUBJECT TO THE CONDITION THAT ON THE FORWARD JOURNEY NO PASSENGERS ARE PICKED -UP AFTER LEAVING KHAYELITSHA AND ON THE RETURN JOURNEY NO PASSENGERS ARE DROPPED-OFF BEFORE REACHING KHAYELITSHA. M51 KHAYELITSHA - MATATIELE _____ FROM TAXI RANK AT THE TREK GARAGE IN LANSDOWNE ROAD KHAYELITSHA, LEFT INTO MEW-WAY, LEFT ONTO R300, ONTO N1 ALONG N1 TO BEAUFORT WEST, INTO DONKIN STREET, RIGHT INTO VOORTREKKER STREET, INTO R61 TO ABERDEEN, LEFT ONTO R57 TO GRAAF REINET, LEFT ONTO N10 TO MIDDELBURG, LEFT ONTO R58 TO STEYNSBURG, MOLTENO, DORDRECHT, ELLIOT, INDWE, MACLAER, MOUNT FLETCHER STRAIGHT TO MATATIELE AND RETURN THE SAME ROUTE. E20 KHAYELITSHA - TSOLO _____ FROM TAXI RANK AT THE TREK GARAGE KHAYELITSHA, INTO LANSDOWNE ROAD, LEFT INTO MEW WAY, LEFT ONTO N2, ALONG N2, LEFT ONTO R300 TOWARDS N1, ONTO N1, ALONG N1 TO RICHMOND, RIGHT ONTO R398, ALONG R398 TO MIDDELBURG, ONTO R56, ALONG R56 TO INDWE, RIGHT ONTO R396, ALONG R396 TO TAXI RANK AT TSOLO AND RETURN ALONG THE SAME ROUTE. F61 KHAYELITSHA - TELLE BRIDGE _____ FROM TAXI RANK AT TREK GARAGE IN LANSDOWNE ROAD KHAYELITSHA, LEFT INTO MEW WAY, LEFT ONTO N2, ALONG N2 TO R300, ONTO R300 TO N1, ONTO N1 TO COLESBERG, RIGHT ONTO R58 TO LADY GREY, RIGHT ONTO R393 TO STERKSPRUIT ONTO PALMIET ΑТ TELLE BRIDGE AND RETURN ALONG THE SAME ROUTE. KHAYELITSHA - EAST LONDON _____ FROM KHAYELITSHA, LEFT ONTO R300, ONTO N1, ALONG N1, TO BEAUFORT WEST, RIGHT INTO R61 TOWARDS GRAAF REINET, PEASTON, THROUGH JANSENVILLE, SOMERSET, BISHO, MDANTSANE, EAST LONDON AND RETURN THE SAME ROUTE. KHAYELITSHA - JOHNANNESBURG -------FROM KHAYELITSHA INTO MEW WAY, RIGHT INTO N2 LEFT TO R300 ONTO N1 ALONG

N1

TO LAINGSBURG, BEAUFORT WEST STRAIGHT INTO N1, THREE SISTER, TURN LEFT N12 VICTORIA WEST BRITSTOWN, HOPE TOWN, BLOEMHOF, KIMBERLEY, WARRENTON, HOPSTAD, VENTERSDORP, POTCHEFSTROOM, JOHANNESBURG AND RETURN.

OP.8246300. (2) MTSOTSO GILBERT MTUSE GM ID NO 4209155587085. (3) DISTRICT: WYNBERG. POSTAL ADDRESS: D114 SIHLE CRESCENT, KHAYELITSHA, 7784 C/O CODETA - KHAYELITSHA CODETA KUWAIT RANK; SOLOMON, TSHUKU AVE; TRUST FUND OFFICE, SITE C; KHAYELITSHA, 7784. (4) ADDITIONAL AUTHORITY, PERMIT NO. 1786391/1 FROM MTSOTSO GILBERT MTUSE GM (15 X PASSENGERS, DISTRICT: WYNBERG). (5) 1 X 15 PASSENGERS. (6) THE CONVEYANCE OF TAXI PASSENGERS. (7) AUTHORITY:

Permit No. 1786391/1 473 - KHAYELITSHA - SEA POINT

FROM TAXI RANK AT SITE C KHAYELITSHA, LEFT INTO LANSDOWNE ROAD TOWARDS MEW WAY, LEFT AT TRAFFIC SIGNAL AT MEW WAY, LEFT ONTO N2, PROCEED ALONG N2 WHICH BECOMES SETTLERS WAY, ALONG SETTLERS WAY, EASTERN BOULEVARD, INTO TABLE BAY BOULEVARD, RIGHT INTO WESTERN BOULEVARD, ALONG WESTERN BOULEVARD, LEFT INTO ASHSTEAD ROAD, RIGHT INTO MAIN ROAD TO REGENT STREET, RIGHT INTO QUEENS ROAD SEA POINT AND RETURN AS FOLLOWS: INTO REGENT STREET, INTO MAIN ROAD, ALONG MAIN ROAD WHICH BECOMES SOMERSET ROAD, LEFT INTO BUITENGRACHT STREET, RIGHT INTO HANS STRIJDOM AVE, LEFT INTO HEERENGRACHT, RIGHT INTO HERTZOG BOULEVARD, RIGHT INTO OSWALD PIROW STREET, RIGHT INTO TOP DECK CAPE TOWN RAILWAY STATION, LEFT INTO OSWALD PIROW STREET, RIGHT INTO EASTERN BOULEVARD, SETTLERS WAY, N2, MEW WAY, LANSDOWNE ROAD TO SITE C KHAYELITSHA SUBJECT TO THE CONDITION THAT PASSENGERS ARE NOT PICKED UP IN SEA POINT AND SUBJECT FURTHER TO THE CONDITION THAT PASSENGERS ARE ONLY PICKED UP AT TOP DECK CAPE TOWN RAILWAY STATION ON THE RETURN JOURNEY. 607 KHAYELITSHA - CAPE TOWN

FROM TAXI RANK AT SITE C, KHAYELITSHA, RIGHT INTO HOZA STREET, LEFT INTO LANSDOWNE ROAD TOWARDS MEW WAY, LEFT AT TRAFFIC SIGNAL AT MEW WAY, LEFT ONTO N2, PROCEED ALONG N2 WHICH BECOMES SETTLERS WAY, ALONG SETTLERS WAY, INTO EASTERN BOULEVARD, LEFT INTO OSWALD PIROW STREET, RIGHT INTO TOP DECK CAPE TOWN RAILWAY STATION CAPE TOWN AND RETURN ALONG THE SAME ROUTE.

D27 KHAYELITSHA - SEA POINT

FROM TAXI RANK AT SITE C KHAYELITSHA, LEFT INTO LANSDOWNE ROAD, LEFT INTO MEW WAY, LEFT ONTO N2, PROCEED ALONG N2 WHICH BECOMES SETTLERS WAY, ALONG SETTLERS WAY, INTO EASTERN BOULEVARD, INTO TABLE BAY BOULEVARD, INTO BUITENGRACHT STREET, RIGHT INTO SOMERSET ROAD, ALONG MAIN ROAD, INTO REGENT STREET SEA POINT AND RETURN AS FOLLOWS: INTO REGENT STREET, INTO MAIN ROAD, INTO SOMERSET ROAD, LEFT INTO BUITENGRACHT STREET, RIGHT INTO HANS STRIJDOM AVENUE, LEFT INTO HEERENGRACHT ROAD, RIGHT INTO HERTZOG BOULEVARD, RIGHT INTO OSWALD PIROW STREET, RIGHT INTO TOP DECK CAPE TOWN RAILWAY STATION CAPE TOWN, LEFT INTO OSWALD PIROW STREET, RIGHT INTO EASTERN BOULEVARD, INTO SETTLERS WAY, INTO MEW WAY, INTO LANSDOWNE ROAD TO TAXI RANK AT SITE C KHAYELITSHA SUBJECT TO THE FOLLOWING CONDITIONS: 1) THAT PASSENGERS ARE NOT PICKED UP IN SEA POINT, 2) SUBJECT TO THE CONDITION THAT PASSENGERS ARE ONLY PICKED UP AT TOP DECK CAPE TOWN RAILWAY STATION ON THE RETURN JOURNEY AND 3) SUBJECT TO THE CONDITION THAT NO PASSENGERS ARE SET DOWN OR PICKED-UP ON WESTERN BOULEVARD. ADDITIONAL AUTHORITY _____ L80 KHAYELITSHA - WILLOWVALE _____ FROM TAXI RANK AT THE TREK GARAGE IN LANSDOWNE ROAD KHAYELITSHA, LEFT INTO MEW WAY, LEFT ONTO R300, ONTO N1 ALONG N1 TO BEAUFORT WEST, INTO DONKIN STREET, RIGHT INTO VOORTREKKER STREET, INTO R61, ALONG R61 TO ABERDEEN, LEFT ONTO R57 TO GRAAFF REINET, THEN ALONG THE R61 TO QUEENSTOWN, COFIMVABA, TSOMO, NGQAMAKHWE, BUTTERWORTH, IDUTYWA STRAIGHT TO WILLOWVALE AND RETURN. 537 KHAYELITSHA - EAST LONDON _____ FROM THE TREK GARAGE IN LANSDOWNE ROAD KHAYELITSHA, LEFT INTO MEW WAY, LEFT ONTO N2, LEFT ONTO R300, ONTO N1, ALONG N1 UNTIL BEAUFORT WEST, RIGHT INTO R61, ALONG R61 TOWARDS GRAAFF REINETTE, TURN RIGHT TO PORT ELIZABETH, THROUGH JANSENVILLE, SOMERSET EAST, ADELAIDE, FORT BEAUFORT, MADALA, ALICE, KING WILLIAMS TOWN TO EAST LONDON AND RETURN ALONG THE SAME ROUTE. C38 KHAYELITSHA - QUEENSTOWN ------FROM THE TAXI RANK AT THE TREK GARAGE IN LANSDOWNE ROAD KHAYELITSHA, LEFT INTO MEW WAY, LEFT ONTO R300, ONTO N1, ALONG N1 TO BEAUFORT WEST, INTO DONKIN STREET, RIGHT INTO VOORTREKKER STREET, INTO R61, ALONG R61 TO ABERDEEN, LEFT ONTO R57 TO GRAAFF REINET, THEN ALONG THE R61 TO QUEENSTOWN, RIGHT INTO ROBERTSON ROAD, RIGHT INTO CALDERWOOD STREET TO TAXI RANK IN CALDERWOOD STREET QUEENSTOWN AND RETURN ALONG THE SAME ROUTE. F55 KHAYELITSHA - KING WILLIAMSTOWN _____ FROM TAXI RANK AT THE TREK GARAGE IN KHAYELITSHA, INTO LANSDOWNE ROAD, LEFT INTO MEW WAY, RIGHT ONTO N2, ALONG N2 TO KING WILLIAMSTOWN AND RETURN ALONG THE SAME ROUTE. L79 KHAYELITSHA - LADY FRERE -------FROM TAXI RANK AT THE TREK GARAGE IN LANSDOWNE ROAD KHAYELITSHA, LEFT INTO MEW WAY, LEFT ONTO R300, ONTO N1 ALONG N1 TO BEAUFORT WEST INTO DONKIN STREET, RIGHT INTO VOORTREKKER STREET, INTO R61, ALONG R61 TO ABERDEEN, LEFT ONTO R57 TO GRAAF REINET, THEN ALONG THE R61 TO QUEENSTOWN, STRAIGHT TO LADY FRERE AND RETURN THE SAME ROUTE. E9 KHAYELITSHA - EAST LONDON _____ FROM TAXI RANK AT THE TREK GARAGE IN KHAYELITSHA, INTO LANSDOWNE ROAD, LEFT INTO MEW WAY, RIGHT ONTO N2, ALONG N2 TO KING WILLIAMSTOWN, ALONG N2 TO THE AMALINDA OFF-RAMP IN EAST LONDON, PROCEED ALONG THE OFF-RAMP TO THE STOP

STREET, TURN RIGHT INTO VOORTREKKER ROAD AND PROCEED ALONG VOORTREKKER ROAD WHICH BECOMES AMALINDA MAIN ROAD TO THE FRERE HOSPITAL, TURN RIGHT INTO LENNOX ROAD AND PROCEED TO THE 4 WAY STOP AT THE ORIENTAL PLAZA, PROCEED ALONG MILNER ROAD TO THE STOP STREET, TURN RIGHT INTO ST. JOHN'S ROAD TO THE ROBOT, THEN TURN LEFT INTO NORTH WEST EXPRESS WAY, PROCEED ALONG NORTH WEST EXPRESS WAY WHICH BECOMES BUFFALO STREET, TURN INTO EAST LONDON TAXI CITY RANK AND RETURN. E98 KHAYELITSHA - UMTATA _____ FROM THE TAXI RANK AT THE TREK GARAGE IN LANSDOWNE ROAD KHAYELITSHA, LEFT INTO MEW WAY, LEFT ONTO R300, ONTO N1, ALONG N1 TO BEAUFORT WEST, INTO DONKIN STREET, RIGHT INTO VOORTREKKER STREET, INTO R61, ALONG R61 TO ABERDEEN, LEFT ONTO R57 TO GRAAFF REINET, THEN ALONG THE R61 TO OUEENSTOWN, RIGHT INTO ROBERTSON ROAD, RIGHT INTO CALDERWOOD STREET TO TAXI RANK IN CALDERWOOD STREET QUEENSTOWN, INTO R61 TO TAXI RANK IN UMTATA AND RETURN ALONG THE SAME ROUTE. 060 KHAYELITSHA - MDANTSANE _____ FROM KHAYELITSHA LEFT INTO MEW WAY, LEFT ONTO R300, RIGHT ONTO N1 ALONG Ν1 TO BEAUFORT WEST RIGHT ONTO R61 TO ABERDEEN, RIGHT ONTO R63 TO KEISKAMMAHOEK, PROCEED ALONG R352 TO TANDALA, LEFT ONTO N2 TO KING WILLIAMS TOWN, RIGHT INTO WELLINGTON STREET TO TAXI RANK IN KING WILLIAMS TOWN, MDANTSANE AND RETURN THE SAME ROUTE. 061 KHAYELITSHA - MDANTSANE _____ FROM KHAYELITSHA LEFT INTO MEW WAY, RIGHT ONTO N2, PAST SOMERSET WEST, GRABOUW, CALEDON, SWELLENDAM, RIVERSDALE, GEORGE, KNYSNA, HUMANSDORP, PORT ELIZABETH, GRAHAMSTOWN TO FISH RIVER NEAR PEDDIE AND RAY TO KING WILLIAMS TOWN MDANTSANE AND RETURN THE SAME ROUTE. E97 KHAYELITSHA - MDANTSANE _____ FROM TAXI RANK AT THE TREK GARAGE IN KHAYELITSHA, INTO LANSDOWNE ROAD, LEFT INTO MEW WAY, RIGHT ONTO N2, ALONG N2 TO PORT ELIZABETH, INTO R72, ALONG R72 TO TAXI RANK IN MDANTSANE AND RETURN ALONG THE SAME ROUTE SUBJECT TO THE CONDITION THAT ON THE FORWARD JOURNEY NO PASSENGERS ARE PICKED -UP AFTER LEAVING KHAYELITSHA AND ON THE RETURN JOURNEY NO PASSENGERS ARE DROPPED-OFF BEFORE REACHING KHAYELITSHA. M51 KHAYELITSHA - MATATIELE _____ FROM TAXI RANK AT THE TREK GARAGE IN LANSDOWNE ROAD KHAYELITSHA, LEFT INTO MEW-WAY, LEFT ONTO R300, ONTO N1 ALONG N1 TO BEAUFORT WEST, INTO DONKIN STREET, RIGHT INTO VOORTREKKER STREET, INTO R61 TO ABERDEEN, LEFT ONTO R57 TO GRAAF REINET, LEFT ONTO N10 TO MIDDELBURG, LEFT ONTO R58 TO STEYNSBURG. MOLTENO, DORDRECHT, ELLIOT, INDWE, MACLAER, MOUNT FLETCHER STRAIGHT TO MATATIELE AND RETURN THE SAME ROUTE. E20 KHAYELITSHA - TSOLO _____ FROM TAXI RANK AT THE TREK GARAGE KHAYELITSHA, INTO LANSDOWNE ROAD, LEFT

INTO MEW WAY, LEFT ONTO N2, ALONG N2, LEFT ONTO R300 TOWARDS N1, ONTO N1, ALONG N1 TO RICHMOND, RIGHT ONTO R398, ALONG R398 TO MIDDELBURG, ONTO R56, ALONG R56 TO INDWE, RIGHT ONTO R396, ALONG R396 TO TAXI RANK AT TSOLO AND RETURN ALONG THE SAME ROUTE. F61 KHAYELITSHA - TELLE BRIDGE _____ FROM TAXI RANK AT TREK GARAGE IN LANSDOWNE ROAD KHAYELITSHA, LEFT INTO MEW WAY, LEFT ONTO N2, ALONG N2 TO R300, ONTO R300 TO N1, ONTO N1 TO COLESBERG, RIGHT ONTO R58 TO LADY GREY, RIGHT ONTO R393 TO STERKSPRUIT ONTO PALMIET AТ TELLE BRIDGE AND RETURN ALONG THE SAME ROUTE. KHAYELITSHA - EAST LONDON _____ FROM KHAYELITSHA, LEFT ONTO R300, ONTO N1, ALONG N1, TO BEAUFORT WEST, RIGHT INTO R61 TOWARDS GRAAF REINET, PEASTON, THROUGH JANSENVILLE, SOMERSET, BISHO, MDANTSANE, EAST LONDON AND RETURN THE SAME ROUTE. KHAYELITSHA - JOHNANNESBURG _____ FROM KHAYELITSHA INTO MEW WAY, RIGHT INTO N2 LEFT TO R300 ONTO N1 ALONG Ν1 TO LAINGSBURG, BEAUFORT WEST STRAIGHT INTO N1, THREE SISTER, TURN LEFT N12 VICTORIA WEST BRITSTOWN, HOPE TOWN, BLOEMHOF, KIMBERLEY, WARRENTON, HOPSTAD, VENTERSDORP, POTCHEFSTROOM, JOHANNESBURG AND RETURN. OP.8246302. (2) DUPANE NNONILE TEKS NT ID NO 5505155884086. (3) DISTRICT: WYNBERG. POSTAL ADDRESS: 1 OSWELL ROAD, MANDALAY, MITCHELLS PLAIN, 7785 C/O CODETA - KHAYELITSHA CODETA KUWAIT RANK; SOLOMON, TSHUKU AVE; TRUST FUND OFFICE, SITE C; KHAYELITSHA, 7784. (4) ADDITIONAL AUTHORITY, PERMIT NO. 1527186/4 FROM DUPANE NNONILE TEKS NT (15 X PASSENGERS, DISTRICT: WYNBERG). (5) 1 X 15 PASSENGERS. (6) THE CONVEYANCE OF TAXI PASSENGERS. (7) AUTHORITY: Permit No. 1527186/4 473 KHAYELITSHA - SEA POINT ***** FROM TAXI RANK AT SITE C KHAYELITSHA, LEFT INTO LANSDOWNE ROAD TOWARDS MEW WAY, LEFT AT TRAFFIC SIGNAL AT MEW WAY, LEFT ONTO N2, PROCEED ALONG N2 WHICH BECOMES SETTLERS WAY, ALONG SETTLERS WAY, EASTERN BOULEVARD, INTO TABLE BAY BOULEVARD, RIGHT INTO WESTERN BOULEVARD, ALONG WESTERN BOULEVARD, LEFT INTO ASHSTEAD ROAD, RIGHT INTO MAIN ROAD TO REGENT STREET, RIGHT INTO QUEENS ROAD SEA POINT AND RETURN AS FOLLOWS: INTO REGENT STREET, INTO MAIN ROAD, ALONG MAIN ROAD WHICH BECOMES SOMERSET ROAD, LEFT INTO BUITENGRACHT STREET, RIGHT INTO HANS STRIJDOM AVE, LEFT INTO HEERENGRACHT, RIGHT INTO HERTZOG BOULEVARD, RIGHT INTO OSWALD PIROW STREET, RIGHT INTO TOP DECK CAPE TOWN RAILWAY STATION, LEFT INTO OSWALD PIROW STREET, RIGHT INTO EASTERN BOULEVARD, SETTLERS WAY, N2, MEW WAY, LANSDOWNE ROAD TO SITE C KHAYELITSHA, SUBJECT TO THE FOLLOWING CONDITIONS: 1) THAT PASSENGERS ARE NOT PICKED UP IN SEA POINT; 2) SUBJECT TO THE CONDITION THAT PASSENGERS ARE ONLY PICKED UP AT TOP DECK, CAPE TOWN RAILWAY STATION ON THE RETURN JOURNEY

AND; 3) SUBJECT TO THE CONDITION THAT NO PASSENGERS ARE SET DOWN OR PICKED UP ON WESTERN BOULEVARD. 607 - KHAYELITSHA - CAPE TOWN FROM TAXI RANK AT SITE C KHAYELITSHA, RIGHT INTO HOZA STREET, LEFT INTO LANSDOWNE ROAD TOWARDS MEW WAY, LEFT AT TRAFFIC SIGNAL AT MEW WAY, LEFT ONTO N2, PROCEED ALONG N2 WHICH BECOMES SETTLERS WAY, ALONG SETTLERS WAY, INTO EASTERN BOULEVARD, LEFT INTO OSWALD PIROW STREET, RIGHT INTO TOP DECK CAPE TOWN RAILWAY STATION CAPE TOWN AND RETURN ALONG THE SAME ROUTE SUBJECT TO THE CONDTION THAT ON THE FORWARD JOURNEY NO PASSENGERS ARE PICKED UP OR SET DOWN AFTER THE VEHICLE HAS LEFT KHAYELITSHA AND ONLY DROPPED OFF AT TOP DECK, CAPE TOWN RAILWAY STATION AND ON THE RETURN JOURNEY NO PASSENGERS BE PICKED UP AFTER LEAVING TOP DECK, CAPE TOWN RAILWAY STATION AND ONLY DROPPED OFF AFTER REACHING KHAYELITSHA. D27 - KHAYELITSHA - SEA POINT ***** FROM TAXI RANK AT SITE C KHAYELITSHA, LEFT INTO LANSDOWNE ROAD, LEFT INTO MEW WAY, LEFT ONTO N2, PROCEED ALONG N2 WHICH BECOMES SETTLERS WAY, ALONG SETTLERS WAY, INTO EASTERN BOULEVARD, INTO TABLE BAY BOULEVARD, INTO BUITENGRACHT STREET, RIGHT INTO SOMERSET ROAD, ALONG MAIN ROAD, INTO REGENT STREET SEA POINT AND RETURN AS FOLLOWS: INTO REGENT STREET, INTO MAIN ROAD, INTO SOMERSET ROAD, LEF TINTO BUITENGRACHT STREET, RIGHT INTO HANS STRIJDOM AVE, LEFT INTO HEERENGRACHT ROAD, RIGHT INTO HERTZOG BOULEVARD, RIGHT INTO OSWALD PIROW STREET, RIGHT INTO TOP DECK CAPE TOWN RAILWAY STATION, CAPE TOWN, LEFT INTO OSWALD PIROW STREET, RIGHT INTO EASTERN BOULEVARD, INTO SETTLERS WAY, INTO MEW WAY, INTO LANSDOWNE ROAD TO TAXI RANK AT SITE C KHAYELITSHA SUBJECT TO THE FOLLOWING CONDITIONS: (1) THAT PASSENGERS ARE NOT PICKED UP IN SEA POINT; (2) SUBJECT TO THE CONDITION THAT PASSENGERS ARE ONLY PICKED UP AT TOP DECK CAPE TOWN RAILWAY STATION ON THE RETURN JOURNEY AND (3) SUBJECT TO THE CONDITION THAT NO PASSENGERS ARE SET DOWN OR PICKED-UP ON WESTERN BOULEVARD. ADDITIONAL AUTHORITY _____ L80 KHAYELITSHA - WILLOWVALE _____ FROM TAXI RANK AT THE TREK GARAGE IN LANSDOWNE ROAD KHAYELITSHA, LEFT TNTO MEW WAY, LEFT ONTO R300, ONTO N1 ALONG N1 TO BEAUFORT WEST, INTO DONKIN STREET, RIGHT INTO VOORTREKKER STREET, INTO R61, ALONG R61 TO ABERDEEN, LEFT ONTO R57 TO GRAAFF REINET, THEN ALONG THE R61 TO QUEENSTOWN, COFIMVABA, TSOMO, NGQAMAKHWE, BUTTERWORTH, IDUTYWA STRAIGHT TO WILLOWVALE AND RETURN. 537 KHAYELITSHA - EAST LONDON _____ FROM THE TREK GARAGE IN LANSDOWNE ROAD KHAYELITSHA, LEFT INTO MEW WAY, LEFT ONTO N2, LEFT ONTO R300, ONTO N1, ALONG N1 UNTIL BEAUFORT WEST, RIGHT INTO

R61, ALONG R61 TOWARDS GRAAFF REINETTE, TURN RIGHT TO PORT ELIZABETH,

THROUGH JANSENVILLE, SOMERSET EAST, ADELAIDE, FORT BEAUFORT, MADALA, ALICE. KING WILLIAMS TOWN TO EAST LONDON AND RETURN ALONG THE SAME ROUTE. C38 KHAYELITSHA - QUEENSTOWN ------FROM THE TAXI RANK AT THE TREK GARAGE IN LANSDOWNE ROAD KHAYELITSHA, LEFT INTO MEW WAY, LEFT ONTO R300, ONTO N1, ALONG N1 TO BEAUFORT WEST, INTO DONKIN STREET, RIGHT INTO VOORTREKKER STREET, INTO R61, ALONG R61 TO ABERDEEN, LEFT ONTO R57 TO GRAAFF REINET, THEN ALONG THE R61 TO OUEENSTOWN, RIGHT INTO ROBERTSON ROAD, RIGHT INTO CALDERWOOD STREET TO TAXI RANK IN CALDERWOOD STREET QUEENSTOWN AND RETURN ALONG THE SAME ROUTE. F55 KHAYELITSHA - KING WILLIAMSTOWN _____ FROM TAXI RANK AT THE TREK GARAGE IN KHAYELITSHA, INTO LANSDOWNE ROAD, LEFT INTO MEW WAY, RIGHT ONTO N2, ALONG N2 TO KING WILLIAMSTOWN AND RETURN ALONG THE SAME ROUTE. L79 KHAYELITSHA - LADY FRERE _____ FROM TAXI RANK AT THE TREK GARAGE IN LANSDOWNE ROAD KHAYELITSHA, LEFT TNTO MEW WAY, LEFT ONTO R300, ONTO N1 ALONG N1 TO BEAUFORT WEST INTO DONKIN STREET, RIGHT INTO VOORTREKKER STREET, INTO R61, ALONG R61 TO ABERDEEN, LEFT ONTO R57 TO GRAAF REINET, THEN ALONG THE R61 TO QUEENSTOWN, STRAIGHT TO LADY FRERE AND RETURN THE SAME ROUTE. E9 KHAYELITSHA - EAST LONDON _____ FROM TAXI RANK AT THE TREK GARAGE IN KHAYELITSHA, INTO LANSDOWNE ROAD, LEFT INTO MEW WAY, RIGHT ONTO N2, ALONG N2 TO KING WILLIAMSTOWN, ALONG N2 TO THE AMALINDA OFF-RAMP IN EAST LONDON, PROCEED ALONG THE OFF-RAMP TO THE STOP STREET, TURN RIGHT INTO VOORTREKKER ROAD AND PROCEED ALONG VOORTREKKER ROAD WHICH BECOMES AMALINDA MAIN ROAD TO THE FRERE HOSPITAL, TURN RIGHT INTO LENNOX ROAD AND PROCEED TO THE 4 WAY STOP AT THE ORIENTAL PLAZA, PROCEED ALONG MILNER ROAD TO THE STOP STREET, TURN RIGHT INTO ST. JOHN'S ROAD TO THE ROBOT, THEN TURN LEFT INTO NORTH WEST EXPRESS WAY, PROCEED ALONG NORTH WEST EXPRESS WAY WHICH BECOMES BUFFALO STREET, TURN INTO EAST LONDON TAXI CITY RANK AND RETURN. E98 KHAYELITSHA - UMTATA _____ FROM THE TAXI RANK AT THE TREK GARAGE IN LANSDOWNE ROAD KHAYELITSHA, LEFT INTO MEW WAY, LEFT ONTO R300, ONTO N1, ALONG N1 TO BEAUFORT WEST, INTO DONKIN STREET, RIGHT INTO VOORTREKKER STREET, INTO R61, ALONG R61 TO ABERDEEN, LEFT ONTO R57 TO GRAAFF REINET, THEN ALONG THE R61 TO OUEENSTOWN, RIGHT INTO ROBERTSON ROAD, RIGHT INTO CALDERWOOD STREET TO TAXI RANK IN CALDERWOOD STREET QUEENSTOWN, INTO R61 TO TAXI RANK IN UMTATA AND RETURN ALONG THE SAME ROUTE. 060 KHAYELITSHA - MDANTSANE _____ FROM KHAYELITSHA LEFT INTO MEW WAY, LEFT ONTO R300, RIGHT ONTO N1 ALONG Ν1 TO BEAUFORT WEST RIGHT ONTO R61 TO ABERDEEN, RIGHT ONTO R63 TO


KEISKAMMAHOEK, PROCEED ALONG R352 TO TANDALA, LEFT ONTO N2 TO KING

WILLIAMS TOWN, RIGHT INTO WELLINGTON STREET TO TAXI RANK IN KING WILLIAMS TOWN, MDANTSANE AND RETURN THE SAME ROUTE. 061 KHAYELITSHA - MDANTSANE _____ FROM KHAYELITSHA LEFT INTO MEW WAY, RIGHT ONTO N2, PAST SOMERSET WEST, GRABOUW, CALEDON, SWELLENDAM, RIVERSDALE, GEORGE, KNYSNA, HUMANSDORP, PORT ELIZABETH, GRAHAMSTOWN TO FISH RIVER NEAR PEDDIE AND RAY TO KING WILLIAMS TOWN MDANTSANE AND RETURN THE SAME ROUTE. E97 KHAYELITSHA - MDANTSANE _____ FROM TAXI RANK AT THE TREK GARAGE IN KHAYELITSHA, INTO LANSDOWNE ROAD, LEFT INTO MEW WAY, RIGHT ONTO N2, ALONG N2 TO PORT ELIZABETH, INTO R72, ALONG R72 TO TAXI RANK IN MDANTSANE AND RETURN ALONG THE SAME ROUTE SUBJECT TO THE CONDITION THAT ON THE FORWARD JOURNEY NO PASSENGERS ARE PICKED -UP AFTER LEAVING KHAYELITSHA AND ON THE RETURN JOURNEY NO PASSENGERS ARE DROPPED-OFF BEFORE REACHING KHAYELITSHA. M51 KHAYELITSHA - MATATIELE _____ FROM TAXI RANK AT THE TREK GARAGE IN LANSDOWNE ROAD KHAYELITSHA, LEFT TNTO MEW-WAY, LEFT ONTO R300, ONTO N1 ALONG N1 TO BEAUFORT WEST, INTO DONKIN STREET, RIGHT INTO VOORTREKKER STREET, INTO R61 TO ABERDEEN, LEFT ONTO R57 TO GRAAF REINET, LEFT ONTO N10 TO MIDDELBURG, LEFT ONTO R58 TO STEYNSBURG, MOLTENO, DORDRECHT, ELLIOT, INDWE, MACLAER, MOUNT FLETCHER STRAIGHT TO MATATIELE AND RETURN THE SAME ROUTE. E20 KHAYELITSHA - TSOLO -------FROM TAXI RANK AT THE TREK GARAGE KHAYELITSHA, INTO LANSDOWNE ROAD, LEFT INTO MEW WAY, LEFT ONTO N2, ALONG N2, LEFT ONTO R300 TOWARDS N1, ONTO N1, ALONG N1 TO RICHMOND, RIGHT ONTO R398, ALONG R398 TO MIDDELBURG, ONTO R56, ALONG R56 TO INDWE, RIGHT ONTO R396, ALONG R396 TO TAXI RANK AT TSOLO AND RETURN ALONG THE SAME ROUTE. F61 KHAYELITSHA - TELLE BRIDGE FROM TAXI RANK AT TREK GARAGE IN LANSDOWNE ROAD KHAYELITSHA, LEFT INTO MEW WAY, LEFT ONTO N2, ALONG N2 TO R300, ONTO R300 TO N1, ONTO N1 TO COLESBERG, RIGHT ONTO R58 TO LADY GREY, RIGHT ONTO R393 TO STERKSPRUIT ONTO PALMIET AΤ TELLE BRIDGE AND RETURN ALONG THE SAME ROUTE. KHAYELITSHA - EAST LONDON _____ FROM KHAYELITSHA, LEFT ONTO R300, ONTO N1, ALONG N1, TO BEAUFORT WEST, RIGHT INTO R61 TOWARDS GRAAF REINET, PEASTON, THROUGH JANSENVILLE, SOMERSET, BISHO, MDANTSANE, EAST LONDON AND RETURN THE SAME ROUTE. KHAYELITSHA - JOHNANNESBURG -------FROM KHAYELITSHA INTO MEW WAY, RIGHT INTO N2 LEFT TO R300 ONTO N1 ALONG Ν1

TO LAINGSBURG, BEAUFORT WEST STRAIGHT INTO N1, THREE SISTER, TURN LEFT N12 VICTORIA WEST BRITSTOWN, HOPE TOWN, BLOEMHOF, KIMBERLEY, WARRENTON, HOPSTAD, VENTERSDORP, POTCHEFSTROOM, JOHANNESBURG AND RETURN. OP.8246303. (2) DUPANE NNONILE TEKS NT ID NO 5505155884086. (3) DISTRICT: WYNBERG. POSTAL ADDRESS: 1 OSWELL ROAD, MANDALAY, MITCHELLS PLAIN, 7785 C/O CODETA - KHAYELITSHA CODETA KUWAIT RANK; SOLOMON, TSHUKU AVE; TRUST FUND OFFICE, SITE C; KHAYELITSHA, 7784. (4) ADDITIONAL AUTHORITY, PERMIT NO. 1527286/8 FROM DUPANE NNONILE TEKS NT (15 X PASSENGERS, DISTRICT: WYNBERG). (5) 1 X 15 PASSENGERS. (6) THE CONVEYANCE OF TAXI PASSENGERS. (7) AUTHORITY: Permit No. 1527286/8 473 KHAYELITSHA - SEA POINT FROM TAXI RANK AT SITE C KHAYELITSHA, LEFT INTO LANSDOWNE ROAD TOWARDS MEW WAY, LEFT AT TRAFFIC SIGNAL AT MEW WAY, LEFT ONTO N2, PROCEED ALONG N2 WHICH BECOMES SETTLERS WAY, ALONG SETTLERS WAY, EASTERN BOULEVARD, INTO TABLE BAY BOULEVARD, RIGHT INTO WESTERN BOULEVARD, ALONG WESTERN BOULEVARD, LEFT INTO ASHSTEAD ROAD, RIGHT INTO MAIN ROAD TO REGENT STREET, RIGHT INTO QUEENS ROAD SEA POINT AND RETURN AS FOLLOWS: INTO REGENT STREET, INTO MAIN ROAD, ALONG MAIN ROAD WHICH BECOMES SOMERSET ROAD, LEFT INTO BUITENGRACHT STREET, RIGHT INTO HANS STRIJDOM AVE, LEFT INTO HEERENGRACHT, RIGHT INTO HERTZOG BOULEVARD, RIGHT INTO OSWALD PIROW STREET, RIGHT INTO TOP DECK CAPE TOWN RAILWAY STATION, LEFT INTO OSWALD PIROW STREET, RIGHT INTO EASTERN BOULEVARD, SETTLERS WAY, N2, MEW WAY, LANSDOWNE ROAD TO SITE C KHAYELITSHA, SUBJECT TO THE FOLLOWING CONDITIONS: 1) THAT PASSENGERS ARE NOT PICKED UP IN SEA POINT; 2) SUBJECT TO THE CONDITION THAT PASSENGERS ARE ONLY PICKED UP AT TOP DECK, CAPE TOWN RAILWAY STATION ON THE RETURN JOURNEY AND; 3) SUBJECT TO THE CONDITION THAT NO PASSENGERS ARE SET DOWN OR PICKED UP ON WESTERN BOULEVARD. 607 - KHAYELITSHA - CAPE TOWN FROM TAXI RANK AT SITE C KHAYELITSHA, RIGHT INTO HOZA STREET, LEFT INTO LANSDOWNE ROAD TOWARDS MEW WAY, LEFT AT TRAFFIC SIGNAL AT MEW WAY, LEFT ONTO N2, PROCEED ALONG N2 WHICH BECOMES SETTLERS WAY, ALONG SETTLERS WAY, INTO EASTERN BOULEVARD, LEFT INTO OSWALD PIROW STREET, RIGHT INTO TOP DECK CAPE TOWN RAILWAY STATION CAPE TOWN AND RETURN ALONG THE SAME ROUTE SUBJECT TO THE CONDTION THAT ON THE FORWARD JOURNEY NO PASSENGERS ARE PICKED UP OR SET DOWN AFTER THE VEHICLE HAS LEFT KHAYELTTSHA AND ONLY DROPPED OFF AT TOP DECK, CAPE TOWN RAILWAY STATION AND ON THE RETURN JOURNEY NO PASSENGERS BE PICKED UP AFTER LEAVING TOP DECK, CAPE TOWN RAILWAY STATION AND ONLY DROPPED OFF AFTER REACHING KHAYELITSHA. D27 - KHAYELITSHA - SEA POINT FROM TAXI RANK AT SITE C KHAYELITSHA, LEFT INTO LANSDOWNE ROAD, LEFT INTO MEW WAY, LEFT ONTO N2, PROCEED ALONG N2 WHICH BECOMES SETTLERS WAY, ALONG SETTLERS WAY, INTO EASTERN

BOULEVARD, INTO TABLE BAY BOULEVARD, INTO BUITENGRACHT STREET, RIGHT INTO SOMERSET ROAD, ALONG MAIN ROAD, INTO REGENT STREET SEA POINT AND RETURN AS FOLLOWS: INTO REGENT STREET, INTO MAIN ROAD, INTO SOMERSET ROAD, LEF TINTO BUITENGRACHT STREET, RIGHT INTO HANS STRIJDOM AVE, LEFT INTO HEERENGRACHT ROAD, RIGHT INTO HERTZOG BOULEVARD, RIGHT INTO OSWALD PIROW STREET, RIGHT INTO TOP DECK CAPE TOWN RAILWAY STATION, CAPE TOWN, LEFT INTO OSWALD PIROW STREET, RIGHT ADDITIONAL AUTHORITY ------L80 KHAYELITSHA - WILLOWVALE ------FROM TAXI RANK AT THE TREK GARAGE IN LANSDOWNE ROAD KHAYELITSHA, LEFT INTO MEW WAY, LEFT ONTO R300, ONTO N1 ALONG N1 TO BEAUFORT WEST, INTO DONKIN STREET, RIGHT INTO VOORTREKKER STREET, INTO R61, ALONG R61 TO ABERDEEN, LEFT ONTO R57 TO GRAAFF REINET, THEN ALONG THE R61 TO QUEENSTOWN, COFIMVABA, TSOMO, NGQAMAKHWE, BUTTERWORTH, IDUTYWA STRAIGHT TO WILLOWVALE AND RETURN. 537 KHAYELITSHA - EAST LONDON _____ FROM THE TREK GARAGE IN LANSDOWNE ROAD KHAYELITSHA, LEFT INTO MEW WAY, LEFT ONTO N2, LEFT ONTO R300, ONTO N1, ALONG N1 UNTIL BEAUFORT WEST, RIGHT INTO R61, ALONG R61 TOWARDS GRAAFF REINETTE, TURN RIGHT TO PORT ELIZABETH, THROUGH JANSENVILLE, SOMERSET EAST, ADELAIDE, FORT BEAUFORT, MADALA, ALICE. KING WILLIAMS TOWN TO EAST LONDON AND RETURN ALONG THE SAME ROUTE. C38 KHAYELITSHA - QUEENSTOWN _____ FROM THE TAXI RANK AT THE TREK GARAGE IN LANSDOWNE ROAD KHAYELITSHA, LEFT INTO MEW WAY, LEFT ONTO R300, ONTO N1, ALONG N1 TO BEAUFORT WEST, INTO DONKIN STREET, RIGHT INTO VOORTREKKER STREET, INTO R61, ALONG R61 TO ABERDEEN, LEFT ONTO R57 TO GRAAFF REINET, THEN ALONG THE R61 TO QUEENSTOWN, RIGHT INTO ROBERTSON ROAD, RIGHT INTO CALDERWOOD STREET TO TAXI RANK IN CALDERWOOD STREET QUEENSTOWN AND RETURN ALONG THE SAME ROUTE. F55 KHAYELITSHA - KING WILLIAMSTOWN FROM TAXI RANK AT THE TREK GARAGE IN KHAYELITSHA, INTO LANSDOWNE ROAD, LEFT INTO MEW WAY, RIGHT ONTO N2, ALONG N2 TO KING WILLIAMSTOWN AND RETURN ALONG THE SAME ROUTE. L79 KHAYELITSHA - LADY FRERE _____ FROM TAXI RANK AT THE TREK GARAGE IN LANSDOWNE ROAD KHAYELITSHA, LEFT TNTO MEW WAY, LEFT ONTO R300, ONTO N1 ALONG N1 TO BEAUFORT WEST INTO DONKIN STREET, RIGHT INTO VOORTREKKER STREET, INTO R61, ALONG R61 TO ABERDEEN, LEFT ONTO R57 TO GRAAF REINET, THEN ALONG THE R61 TO QUEENSTOWN, STRAIGHT TO LADY FRERE AND RETURN THE SAME ROUTE. E9 KHAYELITSHA - EAST LONDON _____ FROM TAXI RANK AT THE TREK GARAGE IN KHAYELITSHA, INTO LANSDOWNE ROAD, LEFT

CONTINUES ON PAGE 162-PART 2



INTO MEW WAY, RIGHT ONTO N2, ALONG N2 TO KING WILLIAMSTOWN, ALONG N2 TO THE AMALINDA OFF-RAMP IN EAST LONDON, PROCEED ALONG THE OFF-RAMP TO THE STOP STREET, TURN RIGHT INTO VOORTREKKER ROAD AND PROCEED ALONG VOORTREKKER ROAD WHICH BECOMES AMALINDA MAIN ROAD TO THE FRERE HOSPITAL, TURN RIGHT INTO LENNOX ROAD AND PROCEED TO THE 4 WAY STOP AT THE ORIENTAL PLAZA, PROCEED ALONG MILNER ROAD TO THE STOP STREET, TURN RIGHT INTO ST. JOHN'S ROAD TO THE ROBOT, THEN TURN LEFT INTO NORTH WEST EXPRESS WAY, PROCEED ALONG NORTH WEST EXPRESS WAY WHICH BECOMES BUFFALO STREET, TURN INTO EAST LONDON TAXI CITY RANK AND RETURN. E98 KHAYELITSHA - UMTATA FROM THE TAXI RANK AT THE TREK GARAGE IN LANSDOWNE ROAD KHAYELITSHA, LEFT INTO MEW WAY, LEFT ONTO R300, ONTO N1, ALONG N1 TO BEAUFORT WEST, INTO DONKIN STREET, RIGHT INTO VOORTREKKER STREET, INTO R61, ALONG R61 TO ABERDEEN, LEFT ONTO R57 TO GRAAFF REINET, THEN ALONG THE R61 TO OUEENSTOWN, RIGHT INTO ROBERTSON ROAD, RIGHT INTO CALDERWOOD STREET TO TAXI RANK IN CALDERWOOD STREET QUEENSTOWN, INTO R61 TO TAXI RANK IN UMTATA AND RETURN ALONG THE SAME ROUTE. 060 KHAYELITSHA - MDANTSANE FROM KHAYELITSHA LEFT INTO MEW WAY, LEFT ONTO R300, RIGHT ONTO N1 ALONG N1 TO BEAUFORT WEST RIGHT ONTO R61 TO ABERDEEN, RIGHT ONTO R63 TO KEISKAMMAHOEK, PROCEED ALONG R352 TO TANDALA, LEFT ONTO N2 TO KING WILLIAMS TOWN, RIGHT INTO WELLINGTON STREET TO TAXI RANK IN KING WILLIAMS TOWN, MDANTSANE AND RETURN THE SAME ROUTE. 061 KHAYELITSHA - MDANTSANE _____ FROM KHAYELITSHA LEFT INTO MEW WAY, RIGHT ONTO N2, PAST SOMERSET WEST, GRABOUW, CALEDON, SWELLENDAM, RIVERSDALE, GEORGE, KNYSNA, HUMANSDORP, PORT ELIZABETH, GRAHAMSTOWN TO FISH RIVER NEAR PEDDIE AND RAY TO KING WILLIAMS TOWN MDANTSANE AND RETURN THE SAME ROUTE. E97 KHAYELITSHA - MDANTSANE FROM TAXI RANK AT THE TREK GARAGE IN KHAYELITSHA, INTO LANSDOWNE ROAD, LEFT INTO MEW WAY, RIGHT ONTO N2, ALONG N2 TO PORT ELIZABETH, INTO R72, ALONG R72 TO TAXI RANK IN MDANTSANE AND RETURN ALONG THE SAME ROUTE SUBJECT TO THE CONDITION THAT ON THE FORWARD JOURNEY NO PASSENGERS ARE PICKED -UP AFTER LEAVING KHAYELITSHA AND ON THE RETURN JOURNEY NO PASSENGERS ARE DROPPED-OFF BEFORE REACHING KHAYELITSHA. M51 KHAYELITSHA - MATATIELE ______ FROM TAXI RANK AT THE TREK GARAGE IN LANSDOWNE ROAD KHAYELITSHA, LEFT INTO MEW-WAY, LEFT ONTO R300, ONTO N1 ALONG N1 TO BEAUFORT WEST, INTO DONKIN STREET, RIGHT INTO VOORTREKKER STREET, INTO R61 TO ABERDEEN, LEFT ONTO R57 TO GRAAF REINET, LEFT ONTO N10 TO MIDDELBURG, LEFT ONTO R58 TO STEYNSBURG, MOLTENO, DORDRECHT, ELLIOT, INDWE, MACLAER, MOUNT FLETCHER STRAIGHT TO MATATIELE AND RETURN THE SAME ROUTE.

E20 KHAYELITSHA - TSOLO _____ FROM TAXI RANK AT THE TREK GARAGE KHAYELITSHA, INTO LANSDOWNE ROAD, LEFT INTO MEW WAY, LEFT ONTO N2, ALONG N2, LEFT ONTO R300 TOWARDS N1, ONTO N1, ALONG N1 TO RICHMOND, RIGHT ONTO R398, ALONG R398 TO MIDDELBURG, ONTO R56. ALONG R56 TO INDWE, RIGHT ONTO R396, ALONG R396 TO TAXI RANK AT TSOLO AND RETURN ALONG THE SAME ROUTE. F61 KHAYELITSHA - TELLE BRIDGE _____ FROM TAXI RANK AT TREK GARAGE IN LANSDOWNE ROAD KHAYELITSHA, LEFT INTO MEW WAY, LEFT ONTO N2, ALONG N2 TO R300, ONTO R300 TO N1, ONTO N1 TO COLESBERG, RIGHT ONTO R58 TO LADY GREY, RIGHT ONTO R393 TO STERKSPRUIT ONTO PALMIET ΑТ TELLE BRIDGE AND RETURN ALONG THE SAME ROUTE. KHAYELITSHA - EAST LONDON _____ FROM KHAYELITSHA, LEFT ONTO R300, ONTO N1, ALONG N1, TO BEAUFORT WEST, RIGHT INTO R61 TOWARDS GRAAF REINET, PEASTON, THROUGH JANSENVILLE, SOMERSET, BISHO, MDANTSANE, EAST LONDON AND RETURN THE SAME ROUTE. KHAYELITSHA - JOHNANNESBURG ------FROM KHAYELITSHA INTO MEW WAY, RIGHT INTO N2 LEFT TO R300 ONTO N1 ALONG N1TO LAINGSBURG, BEAUFORT WEST STRAIGHT INTO N1, THREE SISTER, TURN LEFT N12 VICTORIA WEST BRITSTOWN, HOPE TOWN, BLOEMHOF, KIMBERLEY, WARRENTON, HOPSTAD, VENTERSDORP, POTCHEFSTROOM, JOHANNESBURG AND RETURN. OP.8246304. (2) HANJANA JOSEPH BONGANI JB ID NO 6408086009080. (3) DISTRICT: WYNBERG. POSTAL ADDRESS: 55790 MVUNDLA STR, KUYASA, KHAYELISHA, 7784 C/O CODETA - KHAYELITSHA CODETA KUWAIT RANK; SOLOMON, TSHUKU AVE; TRUST FUND OFFICE, SITE C; KHAYELITSHA, 7784. (4) ADDITIONAL AUTHORITY, PERMIT NO. 1748360/2 FROM HANJANA JOSEPH BONGANI JB (14 X PASSENGERS, DISTRICT: WYNBERG). (5) 1 X 14 PASSENGERS. (6) THE CONVEYANCE OF TAXI PASSENGERS. (7) AUTHORITY: Permit No. 1748360/2 473 KHAYELITSHA-SEA POINT -------FROM TAXI RANK AT SITE C KHAYELITSHA, LEFT INTO LANSDOWNE ROAD TOWARDS MEW WAY, LEFT AT TRAFFIC SIGNAL AT MEW WAY, LEFT ONTO N2, PROCEED ALONG N2 WHICH BECOMES SETTLERS WAY, ALONG SETTLERS WAY, EASTERN BOULEVARD, INTO TABLE BAY BOULEVARD, RIGHT INTO WESTERN BOULEVARD, ALONG WESTERN BOULEVARD, LEFT INTO ASHTEAD ROAD, RIGHT INTO MAIN ROAD TO REGENT STREET, RIGHT INTO QUEENS ROAD SEA POINT AND RETURN AS FOLLOWS: INTO REGENT STREET, INTO MAIN ROAD, ALONG MAIN ROAD WHICH BECOMES SOMERSET ROAD, LEFT INTO BUITENGRACHT STREET, RIGHT INTO HANS STRIJDOM AVE, LEFT INTO HEERENGRACHT, RIGHT INTO HERTZOG BOULEVARD, RIGHT INTO OSWALD PIROW STREET, RIGHT INTO TOP DECK CAPE TOWN RAILWAY STATION, LEFT INTO OSWALD PIROW STREET, RIGHT INTO EASTERN BOULEVARD, SETTLERS WAY, N2, MEW WAY, LANSDOWNE ROAD TO SITE C, KHAYELITSHA

ROAD,

SUBJECT TO THE CONDITION THAT PASSENGERS ARE NOT PICKED UP IN THE SEA POINT AND SUBJECT FURTHER TO THE CONDITION THAT PASSENGERS ARE ONLY PICKED UP ΑТ TOP DECK CAPE TOWN RAILWAY STATION ON THE RETURN JOURNEY. 607 KHAYELITSHA-CAPE TOWN _____ FROM TAXI RANK AT SITE C KHAYELITSHA, RIGHT INTO HOZA STREET, LEFT INTO LANSDOWNE ROAD TOWARDS MEW WAY, LEFT AT TRAFFIC SIGNAL AT MEW WAY, LEFT ONTO N2, PROCEED ALONG N2 WHICH BECOMES SETTLERS WAY, ALONG SETTLERS WAY, INTO EASTERN BOULEVARD, LEFT INTO OSWALD PIROW STREET, RIGHT INTO OP DECK CAPE TOWN RAILWAY STATION CAPE TOWN AND RETURN ALONG THE SAME ROUTE. D27 KHAYELITSHA-SEA POINT _____ FROM TAXI RANK AT SITE C KHAYELITSHA, LEFT INTO LANSDOWNE ROAD, LEFT INTO MEW WAY, LEFT ONTO N2 WHICH BECOMES SETTLERS WAY, ALONG SETTLERS WAY, TNTO EASTERN BOULEVARD, INTO TABLE BAY BOULEVARD, INTO BUITENGRACHT STREET, RIGHT INTO SOMERSET ROAD, ALONG MAIN ROAD, INTO REGENT STREET SEA POINT AND RETURN AS FOLLOWS: INTO REGENT STREET, INTO MAIN ROAD, INTO SOMERSET ROAD, LEFT INTO BUITENGRACHT STREET, RIGHT INTO HERTZOG BOULEVARD, RIGHT INTO OSWALD PIROW STREET, RIGHT INTO TOP DECK CAPE TOWN RAILWAY STATION, CAPE TOWN, LEFT INTO OSWALD PIROW STREET, RIGHT INTO EASTERN BOULEVARD, INTO SETTLERS WAY, MEW WAY, INTO LANSDOWNE ROAD TO TAXI RANK AT SITE C, KHAYELITSHA SUBJECT TO THE FOLLOWING CONDITIONS: (1) THAT PASSENGERS ARE NOT PICKED UP IN SEA POINT, (2) SUBJECT TO THE CONDITION THAT PASSENGERS ARE ONLY PICKED UP AT TOP DECK CAPE TOWN ON THE RETURN JOURNEY. (3) SUBJECT TO THE CONDITION THAT NO PASSENGERS ARE SET DOWN OR PICKED UP ON WESTERN BOULEVARD. E 79:KUWAIT-HARARE _____ FROM SITE C KUWAIT RANK LEFT INTO SOLOMON TSHUKU LEFT INTO MAPHONGWANA AVENUE RIGHT INTO LANSDOWNE ROAD VIA LUZUKO AND DRIFTSAND OLD FAURE ROAD BACK INTO LANSDOWNE ROAD RIGHT INTO SPINE ROAD LEFT INTO NTLAZANE ROAD RIGHT INTO STEVE BIKO ROAD LEFT INTO BUKWAYO ROAD RIGHT INTO NCUMO ROAD RIGHT INTO FUNZA STREET VIA KUYASA INTO WALTER SISULU ROAD VIA MAKAYA OSCAR MPETHA INTO TAMBO ROAD INTO BATANDWA NDONDO ROAD TO HARARE AND RETURN VIA THE SAME ROUTE. E 80:KUWAIT-MAKAYA _____ FROM SITE C KUWAIT RANK LEFT INTO SOLOMO TSHUKU LEFT INTO MAPHONGWANA AVENUE RIGHT INTO LANSDOWNE ROAD VIA LUZUKO AND DRIFTSAND OLD FAURE BACK INTO LANSDOWNE ROAD RIGHT INTO MEW WAY LEFT INTO PAMA ROAD RIGHT INTO KUSASA ROAD INTO MAKABENI ROAD LEFT INTO SPINE ROAD INTO LWANDLE DRIVE INTO ALBERTINA SISULU INTO MONGEZI ROAD INTO LAWULO RIGHT TO LANSDOWNE INTO TUTU AVENUE RIGHT INTO LANSDOWNE ROAD LEFT INTO LINDELA ROAD TO MAKAZA AND RETURN VIA THE SAME ROUTE. E81 KUWAIT - MACASSAR _____ FROM TAXI RANK IN SITE C KUWAIT, RIGHT INTO SOLOMON TSHUKU STREET, LEFT INTO LANSDOWNE ROAD, RIGHT INTO MEW WAY, LEFT INTO PAMA ROAD, LEFT INTO

BONGA DRIVE (M45), INTO SULANI DRIVE, INTO NYATHI AVE, INTO LANSDOWNE

RIGHT INTO FUKUTHA ROAD, INTO CEKECHA ROAD TO MACASSAR AND RETURN ALONG THE SAME ROUTE. ADDITIONAL AUTHORITY _____ KHAYELITSHA LONG DISTANCE ROUTES ______ L80 KHAYELITSHA - WILLOWVALE _____ FROM TAXI RANK AT THE TREK GARAGE IN LANSDOWNE ROAD KHAYELITSHA, LEFT INTO MEW WAY, LEFT ONTO R300, ONTO N1 ALONG N1 TO BEAUFORT WEST, INTO DONKIN STREET, RIGHT INTO VOORTREKKER STREET, INTO R61, ALONG R61 TO ABERDEEN, LEFT ONTO R57 TO GRAAFF REINET, THEN ALONG THE R61 TO QUEENSTOWN, COFIMVABA, TSOMO, NGQAMAKHWE, BUTTERWORTH, IDUTYWA STRAIGHT TO WILLOWVALE AND RETURN. 537 KHAYELITSHA - EAST LONDON _____ FROM THE TREK GARAGE IN LANSDOWNE ROAD KHAYELITSHA, LEFT INTO MEW WAY, LEFT ONTO N2, LEFT ONTO R300, ONTO N1, ALONG N1 UNTIL BEAUFORT WEST, RIGHT INTO R61, ALONG R61 TOWARDS GRAAFF REINETTE, TURN RIGHT TO PORT ELIZABETH, THROUGH JANSENVILLE, SOMERSET EAST, ADELAIDE, FORT BEAUFORT, MADALA, ALICE, KING WILLIAMS TOWN TO EAST LONDON AND RETURN ALONG THE SAME ROUTE. C38 KHAYELITSHA - QUEENSTOWN _____ FROM THE TAXI RANK AT THE TREK GARAGE IN LANSDOWNE ROAD KHAYELITSHA, LEFT INTO MEW WAY, LEFT ONTO R300, ONTO N1, ALONG N1 TO BEAUFORT WEST, INTO DONKIN STREET, RIGHT INTO VOORTREKKER STREET, INTO R61, ALONG R61 TO ABERDEEN, LEFT ONTO R57 TO GRAAFF REINET, THEN ALONG THE R61 TO QUEENSTOWN, RIGHT INTO ROBERTSON ROAD, RIGHT INTO CALDERWOOD STREET TO TAXI RANK IN CALDERWOOD STREET QUEENSTOWN AND RETURN ALONG THE SAME ROUTE. F55 KHAYELITSHA - KING WILLIAMSTOWN _____ FROM TAXI RANK AT THE TREK GARAGE IN KHAYELITSHA, INTO LANSDOWNE ROAD, LEFT INTO MEW WAY, RIGHT ONTO N2, ALONG N2 TO KING WILLIAMSTOWN AND RETURN ALONG THE SAME ROUTE. L79 KHAYELITSHA - LADY FRERE _____ FROM TAXI RANK AT THE TREK GARAGE IN LANSDOWNE ROAD KHAYELITSHA, LEFT TNTO MEW WAY, LEFT ONTO R300, ONTO N1 ALONG N1 TO BEAUFORT WEST INTO DONKIN STREET, RIGHT INTO VOORTREKKER STREET, INTO R61, ALONG R61 TO ABERDEEN, LEFT ONTO R57 TO GRAAF REINET, THEN ALONG THE R61 TO QUEENSTOWN, STRAIGHT TO LADY FRERE AND RETURN THE SAME ROUTE. E9 KHAYELITSHA - EAST LONDON _____ FROM TAXI RANK AT THE TREK GARAGE IN KHAYELITSHA, INTO LANSDOWNE ROAD, LEFT INTO MEW WAY, RIGHT ONTO N2, ALONG N2 TO KING WILLIAMSTOWN, ALONG N2 TO THE AMALINDA OFF-RAMP IN EAST LONDON, PROCEED ALONG THE OFF-RAMP TO THE STOP

STREET, TURN RIGHT INTO VOORTREKKER ROAD AND PROCEED ALONG VOORTREKKER ROAD WHICH BECOMES AMALINDA MAIN ROAD TO THE FRERE HOSPITAL, TURN RIGHT INTO LENNOX ROAD AND PROCEED TO THE 4 WAY STOP AT THE ORIENTAL PLAZA, PROCEED ALONG MILNER ROAD TO THE STOP STREET, TURN RIGHT INTO ST. JOHN'S ROAD TO THE ROBOT, THEN TURN LEFT INTO NORT WEST EXPRESS WAY, PROCEED ALONG NORTH WEST EXPRESS WAY WHICH BECOMES BUFFALO STREET, TURN INTO EAST LONDON TAXI CITY RANK AND RETURN. E98 KHAYELITSHA - UMTATA _____ FROM THE TAXI RANK AT THE TREK GARAGE IN LANSDOWNE ROAD KHAYELITSHA, LEFT INTO MEW WAY, LEFT ONTO R300, ONTO N1, ALONG N1 TO BEAUFORT WEST, INTO DONKIN STREET, RIGHT INTO VOORTREKKER STREET, INTO R61, ALONG R61 TO ABERDEEN, LEFT ONTO R57 TO GRAAFF REINET, THEN ALONG THE R61 TO QUEENSTOWN, RIGHT INTO ROBERTSON ROAD, RIGHT INTO CALDERWOOD STREET TO TAXI RANK IN CALDERWOOD STREET QUEENSTOWN, INTO R61 TO TAXI RANK IN UMTATA AND RETURN ALONG THE SAME ROUTE. 060 KHAYELITSHA - MDANTSANE _____ FROM KHAYELITSHA LEFT INTO MEW WAY, LEFT ONTO R300, RIGHT ONTO N1 ALONG N1 TO BEAUFORT WEST RIGHT ONTO R61 TO ABERDEEN, RIGHT ONTO R63 TO KEISKAMMAHOEK, PROCEED ALONG R352 TO TANDALA, LEFT ONTO N2 TO KING WILLIAMS TOWN, RIGHT INTO WELLINGTON STREET TO TAXI RANK IN KING WILLIAMS TOWN, MDANTSANE AND RETURN THE SAME ROUTE. 061 KHAYELITSHA - MDANTSANE _____ FROM KHAYELITSHA LEFT INTO MEW WAY, RIGHT ONTO N2, PAST SOMERSET WEST, GRABOUW, CALEDON, SWELLENDAM, RIVERSDALE, GEORGE, KNYSNA, HUMANSDORP, PORT ELIZABETH, GRAHAMSTOWN TO FISH RIVER NEAR PEDDIE AND RAY TO KING WILLIAMS TOWN MDANTSANE AND RETURN THE SAME ROUTE. E97 KHAYELITSHA - MDANTSANE _____ FROM TAXI RANK AT THE TREK GARAGE IN KHAYELITSHA, INTO LANSDOWNE ROAD, LEFT INTO MEW WAY, RIGHT ONTO N2, ALONG N2 TO PORT ELIZABETH, INTO R72, ALONG R72 TO TAXI RANK IN MDANTSANE AND RETURN ALONG THE SAME ROUTE SUBJECT TO THE CONDITION THAT ON THE FORWARD JOURNEY NO PASSENGERS ARE PICKED -UP AFTER LEAVING KHAYELITSHA AND ON THE RETURN JOURNEY NO PASSENGERS ARE DROPPED-OFF BEFORE REACHING KHAYELITSHA. M51 KHAYELITSHA - MATATIELE _____ FROM TAXI RANK AT THE TREK GARAGE IN LANSDOWNE ROAD KHAYELITSHA, LEFT INTO MEW-WAY, LEFT ONTO R300, ONTO N1 ALONG N1 TO BEAUFORT WEST, INTO DONKIN STREET, RIGHT INTO VOORTREKKER STREET, INTO R61 TO ABERDEEN, LEFT ONTO R57 TO GRAAF REINET, LEFT ONTO N10 TO MIDDELBURG, LEFT ONTO R58 TO STEYNSBURG, MOLTENO, DORDRECHT, ELLIOT, INDWE, MACLAER, MOUNT FLETCHER STRAIGHT TO MATATIELE AND RETURN THE SAME ROUTE. E20 KHAYELITSHA - TSOLO FROM TAXI RANK AT THE TREK GARAGE KHAYELITSHA, INTO LANSDOWNE ROAD, LEFT

INTO MEW WAY, LEFT ONTO N2, ALONG N2, LEFT ONTO R300 TOWARDS N1, ONTO N1,

ALONG N1 TO RICHMOND, RIGHT ONTO R398, ALONG R398 TO MIDDELBURG, ONTO R56, ALONG R56 TO INDWE, RIGHT ONTO R396, ALONG R396 TO TAXI RANK AT TSOLO AND RETURN ALONG THE SAME ROUTE. F61 KHAYELITSHA - TELLE BRIDGE _____ FROM TAXI RANK AT TREK GARAGE IN LANSDOWNE ROAD KHAYELITSHA, LEFT INTO MEW WAY, LEFT ONTO N2, ALONG N2 TO R300, ONTO R300 TO N1, ONTO N1 TO COLESBERG. RIGHT ONTO R58 TO LADY GREY, RIGHT ONTO R393 TO STERKSPRUIT ONTO PALMIET ΑТ TELLE BRIDGE AND RETURN ALONG THE SAME ROUTE. KHAYELITSHA - EAST LONDON _____ FROM KHAYELITSHA, LEFT ONTO R300, ONTO N1, ALONG N1, TO BEAUFORT WEST, RIGHT INTO R61 TOWARDS GRAAF REINET, PEASTON, THROUGH JANSENVILLE, SOMERSET, BISHO, MDANTSANE, EAST LONDON AND RETURN THE SAME ROUTE. KHAYELITSHA - JOHNANNESBURG _____ FROM KHAYELITSHA INTO MEW WAY, RIGHT INTO N2 LEFT TO R300 ONTO N1 ALONG N1 TO LAINGSBURG, BEAUFORT WEST STRAIGHT INTO N1, THREE SISTER, TURN LEFT N12 VICTORIA WEST BRITSTOWN, HOPE TOWN, BLOEMHOF, KIMBERLEY, WARRENTON, HOPSTAD, VENTERSDORP, POTCHEFSTROOM, JOHANNESBURG AND RETURN. OP.8246305. (2) DUPANE NNONILE TEKS NT ID NO 5505155884086. (3) DISTRICT: WYNBERG. POSTAL ADDRESS: 1 OSWELL ROAD, MANDALAY, MITCHELLS PLAIN, 7785 C/O CODETA - KHAYELITSHA CODETA KUWAIT RANK; SOLOMON, TSHUKU AVE; TRUST FUND OFFICE, SITE C; KHAYELITSHA, 7784. (4) ADDITIONAL AUTHORITY, PERMIT NO. 1527187/6 FROM DUPANE NNONILE TEKS NT (15 X PASSENGERS, DISTRICT: WYNBERG). (5) 1 X 15 PASSENGERS. (6) THE CONVEYANCE OF TAXI PASSENGERS. (7) AUTHORITY: Permit No. 1527187/6 473 KHAYELITSHA - SEA POINT ****** FROM TAXI RANK AT SITE C KHAYELITSHA, LEFT INTO LANSDOWNE ROAD TOWARDS MEW WAY, LEFT AT TRAFFIC SIGNAL AT MEW WAY, LEFT ONTO N2, PROCEED ALONG N2 WHICH BECOMES SETTLERS WAY, ALONG SETTLERS WAY, EASTERN BOULEVARD, INTO TABLE BAY BOULEVARD, RIGHT INTO WESTERN BOULEVARD, ALONG WESTERN BOULEVARD, LEFT INTO ASHSTEAD ROAD, RIGHT INTO MAIN ROAD TO REGENT STREET, RIGHT INTO QUEENS ROAD SEA POINT AND RETURN AS FOLLOWS: INTO REGENT STREET, INTO MAIN ROAD, ALONG MAIN ROAD WHICH BECOMES SOMERSET ROAD, LEFT INTO BUITENGRACHT STREET, RIGHT INTO HANS STRIJDOM AVE, LEFT INTO HEERENGRACHT, RIGHT INTO HERTZOG BOULEVARD, RIGHT INTO OSWALD PIROW STREET, RIGHT INTO TOP DECK CAPE TOWN RAILWAY STATION, LEFT INTO OSWALD PIROW STREET, RIGHT INTO EASTERN BOULEVARD, SETTLERS WAY, N2, MEW WAY, LANSDOWNE ROAD TO SITE C KHAYELITSHA, SUBJECT TO THE FOLLOWING CONDITIONS: 1) THAT PASSENGERS ARE NOT PICKED UP IN SEA POINT; 2) SUBJECT TO THE CONDITION THAT PASSENGERS ARE ONLY PICKED UP AT TOP DECK, CAPE TOWN RAILWAY STATION ON THE RETURN JOURNEY

AND; 3) SUBJECT TO THE CONDITION THAT NO PASSENGERS ARE SET DOWN OR PICKED UP ON WESTERN BOULEVARD. 607 - KHAYELITSHA - CAPE TOWN FROM TAXI RANK AT SITE C KHAYELITSHA, RIGHT INTO HOZA STREET, LEFT INTO LANSDOWNE ROAD TOWARDS MEW WAY, LEFT AT TRAFFIC SIGNAL AT MEW WAY, LEFT ONTO N2, PROCEED ALONG N2 WHICH BECOMES SETTLERS WAY, ALONG SETTLERS WAY, INTO EASTERN BOULEVARD, LEFT INTO OSWALD PIROW STREET, RIGHT INTO TOP DECK CAPE TOWN RAILWAY STATION CAPE TOWN AND RETURN ALONG THE SAME ROUTE SUBJECT TO THE CONDTION THAT ON THE FORWARD JOURNEY NO PASSENGERS ARE PICKED UP OR SET DOWN AFTER THE VEHICLE HAS LEFT KHAYELITSHA AND ONLY DROPPED OFF AT TOP DECK, CAPE TOWN RAILWAY STATION AND ON THE RETURN JOURNEY NO PASSENGERS BE PICKED UP AFTER LEAVING TOP DECK, CAPE TOWN RAILWAY STATION AND ONLY DROPPED OFF AFTER REACHING KHAYELITSHA. D27 - KHAYELITSHA - SEA POINT ***** FROM TAXI RANK AT SITE C KHAYELITSHA, LEFT INTO LANSDOWNE ROAD, LEFT INTO MEW WAY, LEFT ONTO N2, PROCEED ALONG N2 WHICH BECOMES SETTLERS WAY, ALONG SETTLERS WAY, INTO EASTERN BOULEVARD, INTO TABLE BAY BOULEVARD, INTO BUITENGRACHT STREET, RIGHT INTO SOMERSET ROAD, ALONG MAIN ROAD, INTO REGENT STREET SEA POINT AND RETURN AS FOLLOWS: INTO REGENT STREET, INTO MAIN ROAD, INTO SOMERSET ROAD, LEF TINTO BUITENGRACHT STREET, RIGHT INTO HANS STRIJDOM AVE, LEFT INTO HEERENGRACHT ROAD, RIGHT INTO HERTZOG BOULEVARD, RIGHT INTO OSWALD PIROW STREET, RIGHT INTO TOP DECK CAPE TOWN RAILWAY STATION, CAPE TOWN, LEFT INTO OSWALD PIROW STREET, RIGHT INTO EASTERN BOULEVARD, INTO SETTLERS WAY, INTO MEW WAY, INTO LANSDOWNE ROAD TO TAXI RANK AT SITE C KHAYELITSHA SUBJECT TO THE FOLLOWING CONDITIONS: (1) THAT PASSENGERS ARE NOT PICKED UP IN SEA POINT; (2) SUBJECT TO THE CONDITION THAT PASSENGERS ARE ONLY PICKED UP AT TOP DECK CAPE TOWN RAILWAY STATION ON THE RETURN JOURNEY AND (3) SUBJECT TO THE CONDITION THAT NO PASSENGERS ARE SET DOWN OR PICKED-UP ON WESTERN BOULEVARD. ADDITIONAL AUTHORITY _____ L80 KHAYELITSHA - WILLOWVALE ------FROM TAXI RANK AT THE TREK GARAGE IN LANSDOWNE ROAD KHAYELITSHA, LEFT TNTO MEW WAY, LEFT ONTO R300, ONTO N1 ALONG N1 TO BEAUFORT WEST, INTO DONKIN STREET, RIGHT INTO VOORTREKKER STREET, INTO R61, ALONG R61 TO ABERDEEN, LEFT ONTO R57 TO GRAAFF REINET, THEN ALONG THE R61 TO QUEENSTOWN, COFIMVABA, TSOMO, NGQAMAKHWE, BUTTERWORTH, IDUTYWA STRAIGHT TO WILLOWVALE AND RETURN. 537 KHAYELITSHA - EAST LONDON _____ FROM THE TREK GARAGE IN LANSDOWNE ROAD KHAYELITSHA, LEFT INTO MEW WAY, LEFT ONTO N2, LEFT ONTO R300, ONTO N1, ALONG N1 UNTIL BEAUFORT WEST, RIGHT INTO

R61, ALONG R61 TOWARDS GRAAFF REINETTE, TURN RIGHT TO PORT ELIZABETH,

THROUGH JANSENVILLE, SOMERSET EAST, ADELAIDE, FORT BEAUFORT, MADALA, ALICE, KING WILLIAMS TOWN TO EAST LONDON AND RETURN ALONG THE SAME ROUTE. C38 KHAYELITSHA - QUEENSTOWN _____ FROM THE TAXI RANK AT THE TREK GARAGE IN LANSDOWNE ROAD KHAYELITSHA, LEFT INTO MEW WAY, LEFT ONTO R300, ONTO N1, ALONG N1 TO BEAUFORT WEST, INTO DONKIN STREET, RIGHT INTO VOORTREKKER STREET, INTO R61, ALONG R61 TO ABERDEEN, LEFT ONTO R57 TO GRAAFF REINET, THEN ALONG THE R61 TO QUEENSTOWN, RIGHT INTO ROBERTSON ROAD, RIGHT INTO CALDERWOOD STREET TO TAXI RANK IN CALDERWOOD STREET QUEENSTOWN AND RETURN ALONG THE SAME ROUTE. F55 KHAYELITSHA - KING WILLIAMSTOWN _____ FROM TAXI RANK AT THE TREK GARAGE IN KHAYELITSHA, INTO LANSDOWNE ROAD, LEFT INTO MEW WAY, RIGHT ONTO N2, ALONG N2 TO KING WILLIAMSTOWN AND RETURN ALONG THE SAME ROUTE. L79 KHAYELITSHA - LADY FRERE FROM TAXI RANK AT THE TREK GARAGE IN LANSDOWNE ROAD KHAYELITSHA, LEFT TNTO MEW WAY, LEFT ONTO R300, ONTO N1 ALONG N1 TO BEAUFORT WEST INTO DONKIN STREET, RIGHT INTO VOORTREKKER STREET, INTO R61, ALONG R61 TO ABERDEEN, LEFT ONTO R57 TO GRAAF REINET, THEN ALONG THE R61 TO QUEENSTOWN, STRAIGHT TO LADY FRERE AND RETURN THE SAME ROUTE. E9 KHAYELITSHA - EAST LONDON ------FROM TAXI RANK AT THE TREK GARAGE IN KHAYELITSHA, INTO LANSDOWNE ROAD, LEFT INTO MEW WAY, RIGHT ONTO N2, ALONG N2 TO KING WILLIAMSTOWN, ALONG N2 TO THE AMALINDA OFF-RAMP IN EAST LONDON, PROCEED ALONG THE OFF-RAMP TO THE STOP STREET, TURN RIGHT INTO VOORTREKKER ROAD AND PROCEED ALONG VOORTREKKER ROAD WHICH BECOMES AMALINDA MAIN ROAD TO THE FRERE HOSPITAL, TURN RIGHT INTO LENNOX ROAD AND PROCEED TO THE 4 WAY STOP AT THE ORIENTAL PLAZA, PROCEED ALONG MILNER ROAD TO THE STOP STREET, TURN RIGHT INTO ST. JOHN'S ROAD TO THE ROBOT, THEN TURN LEFT INTO NORTH WEST EXPRESS WAY, PROCEED ALONG NORTH WEST EXPRESS WAY WHICH BECOMES BUFFALO STREET, TURN INTO EAST LONDON TAXI CITY RANK AND RETURN. E98 KHAYELITSHA - UMTATA _____ FROM THE TAXI RANK AT THE TREK GARAGE IN LANSDOWNE ROAD KHAYELITSHA, LEFT INTO MEW WAY, LEFT ONTO R300, ONTO N1, ALONG N1 TO BEAUFORT WEST, INTO DONKIN STREET, RIGHT INTO VOORTREKKER STREET, INTO R61, ALONG R61 TO ABERDEEN, LEFT ONTO R57 TO GRAAFF REINET, THEN ALONG THE R61 TO QUEENSTOWN, RIGHT INTO ROBERTSON ROAD, RIGHT INTO CALDERWOOD STREET TO TAXI RANK IN CALDERWOOD STREET QUEENSTOWN, INTO R61 TO TAXI RANK IN UMTATA AND RETURN ALONG THE SAME ROUTE. 060 KHAYELITSHA - MDANTSANE FROM KHAYELITSHA LEFT INTO MEW WAY, LEFT ONTO R300, RIGHT ONTO N1 ALONG Ν1

TO BEAUFORT WEST RIGHT ONTO R61 TO ABERDEEN, RIGHT ONTO R63 TO

KEISKAMMAHOEK, PROCEED ALONG R352 TO TANDALA, LEFT ONTO N2 TO KING WILLIAMS TOWN, RIGHT INTO WELLINGTON STREET TO TAXI RANK IN KING WILLIAMS TOWN, MDANTSANE AND RETURN THE SAME ROUTE. 061 KHAYELITSHA - MDANTSANE _____ FROM KHAYELITSHA LEFT INTO MEW WAY, RIGHT ONTO N2, PAST SOMERSET WEST, GRABOUW, CALEDON, SWELLENDAM, RIVERSDALE, GEORGE, KNYSNA, HUMANSDORP, PORT ELIZABETH, GRAHAMSTOWN TO FISH RIVER NEAR PEDDIE AND RAY TO KING WILLIAMS TOWN MDANTSANE AND RETURN THE SAME ROUTE. E97 KHAYELITSHA - MDANTSANE ------FROM TAXI RANK AT THE TREK GARAGE IN KHAYELITSHA, INTO LANSDOWNE ROAD, LEFT INTO MEW WAY, RIGHT ONTO N2, ALONG N2 TO PORT ELIZABETH, INTO R72, ALONG R72 TO TAXI RANK IN MDANTSANE AND RETURN ALONG THE SAME ROUTE SUBJECT TO THE CONDITION THAT ON THE FORWARD JOURNEY NO PASSENGERS ARE PICKED -UP AFTER LEAVING KHAYELITSHA AND ON THE RETURN JOURNEY NO PASSENGERS ARE DROPPED-OFF BEFORE REACHING KHAYELITSHA. M51 KHAYELITSHA - MATATIELE _____ FROM TAXI RANK AT THE TREK GARAGE IN LANSDOWNE ROAD KHAYELITSHA, LEFT INTO MEW-WAY, LEFT ONTO R300, ONTO N1 ALONG N1 TO BEAUFORT WEST, INTO DONKIN STREET, RIGHT INTO VOORTREKKER STREET, INTO R61 TO ABERDEEN, LEFT ONTO R57 TO GRAAF REINET, LEFT ONTO N10 TO MIDDELBURG, LEFT ONTO R58 TO STEYNSBURG, MOLTENO, DORDRECHT, ELLIOT, INDWE, MACLAER, MOUNT FLETCHER STRAIGHT TO MATATIELE AND RETURN THE SAME ROUTE. E20 KHAYELITSHA - TSOLO _____ FROM TAXI RANK AT THE TREK GARAGE KHAYELITSHA, INTO LANSDOWNE ROAD, LEFT INTO MEW WAY, LEFT ONTO N2, ALONG N2, LEFT ONTO R300 TOWARDS N1, ONTO N1, ALONG N1 TO RICHMOND, RIGHT ONTO R398, ALONG R398 TO MIDDELBURG, ONTO R56, ALONG R56 TO INDWE, RIGHT ONTO R396, ALONG R396 TO TAXI RANK AT TSOLO AND RETURN ALONG THE SAME ROUTE. F61 KHAYELITSHA - TELLE BRIDGE _____ FROM TAXI RANK AT TREK GARAGE IN LANSDOWNE ROAD KHAYELITSHA, LEFT INTO MEW WAY, LEFT ONTO N2, ALONG N2 TO R300, ONTO R300 TO N1, ONTO N1 TO COLESBERG, RIGHT ONTO R58 TO LADY GREY, RIGHT ONTO R393 TO STERKSPRUIT ONTO PALMIET ΑТ TELLE BRIDGE AND RETURN ALONG THE SAME ROUTE. KHAYELITSHA - EAST LONDON _____ FROM KHAYELITSHA, LEFT ONTO R300, ONTO N1, ALONG N1, TO BEAUFORT WEST, RIGHT INTO R61 TOWARDS GRAAF REINET, PEASTON, THROUGH JANSENVILLE, SOMERSET, BISHO, MDANTSANE, EAST LONDON AND RETURN THE SAME ROUTE. KHAYELITSHA - JOHNANNESBURG _____ FROM KHAYELITSHA INTO MEW WAY, RIGHT INTO N2 LEFT TO R300 ONTO N1 ALONG Ν1

No. 35418 171

TO LAINGSBURG, BEAUFORT WEST STRAIGHT INTO N1, THREE SISTER, TURN LEFT N12 VICTORIA WEST BRITSTOWN, HOPE TOWN, BLOEMHOF, KIMBERLEY, WARRENTON, HOPSTAD, VENTERSDORP, POTCHEFSTROOM, JOHANNESBURG AND RETURN. OP.8246306. (2) MFIHLO ALFRED MAWETHU AM ID NO 6003075766087. (3) DISTRICT: WYNBERG. POSTAL ADDRESS: NO 71 KIPLING AVENUE, MANDALAY, MITCHELLS PLAIN, 7785 C/O CODETA - KHAYELITSHA CODETA KUWAIT RANK; SOLOMON, TSHUKU AVE; TRUST FUND OFFICE, SITE C; KHAYELITSHA, 7784. (4) ADDITIONAL AUTHORITY, PERMIT NO. 1566801/5 FROM MFIHLO ALFRED MAWETHU AM (15 X PASSENGERS, DISTRICT: WYNBERG). (5) 1 X 15 PASSENGERS. (6) THE CONVEYANCE OF TAXI PASSENGERS. (7) AUTHORITY: Permit No. 1566801/5 E79 KUWAIT - HARARE _____ FROM TAXI RANK IN SITE C KUWAIT, LEFT INTO SOLOMON TSHUKU STREET, LEFT TNTO MAPHONGWANA AVE, RIGHT INTO LANSDOWNE ROAD, INTO LUZUKO AND DRIFTSAND, INTO OLD FAURE ROAD, BACK INTO LANSDOWNE ROAD, RIGHT INTO MEW WAY, LEFT INTO PAMA ROAD, RIGHT INTO KUSANA ROAD, RIGHT INTO MAKABENI ROAD, LEFT INTO SPINE ROAD, LEFT INTO NTLAZANE ROAD, RIGHT INTO STEVE BIKO ROAD, LEFT INTO BUKWAYO ROAD, RIGHT INTO NCUMO ROAD, RIGHT INTO FUNZA STREET, INTO KUYASA. INTO WALTER SISULU ROAD, INTO MAKAYA OSCAR MPETHA, INTO TAMBO ROAD, INTO BATANDWA NDONDO ROAD TO HARARE AND RETURN ALONG THE SAME ROUTE. E80 KUWAIT - MAKAZA _____ FROM TAXI RANK IN SITE C KUWAIT, LEFT INTO SOLOMON TSHUKU STREET, LEFT TNTO MAPHONGWANA AVE, RIGHT INTO LANSDOWNE ROAD, INTO LUZUKO AND DRIFTSAND, INTO OLD FAURE ROAD, BACK INTO LANSDOWNE ROAD, RIGHT INTO MEW WAY, LEFT INTO PAMA ROAD, RIGHT INTO KUSANA ROAD, RIGHT INTO MAKABENI ROAD, LEFT INTO SPINE ROAD, INTO LWANDLE DRIVE, INTO ALBERTINA SISULU, INTO MONGEZI ROAD, INTO LAWULO, RIGHT INTO LANSDOWNE ROAD, INTO TUTUAVE, RIGHT INTO LINDELA ROAD TO MAKAZA AND RETURN ALONG THE SAME ROUTE. E81 KUWAIT - MACASSAR _____ FROM TAXI RANK IN SITE C KUWAIT, RIGHT INTO SOLOMON TSHUKU STREET, LEFT INTO LANSDOWNE ROAD, RIGHT INTO MEW WAY, LEFT INTO PAMA ROAD, LEFT INTO BONGA DRIVE (M45), INTO SULANI DRIVE, INTO NYATHI AVE, INTO LANSDOWNE ROAD, RIGHT INTO FUKUTHA ROAD, INTO CEKECHA ROAD TO MACASSAR AND RETURN ALONG THE SAME ROUTE. 607 KHAYELITSHA -CAPE TOWN _____ FROM TAXI RANK AT SITE C, KHAYELITSHA, RIGHT INTO HOZA STREET, LEFT INTO LANSDOWNE ROAD TOWARDS MEW WAY, LEFT AT TRAFFIC SIGNAL AT MEW WAY, LEFT ONTO N2, PROCEED ALONG N2 WHICH BECOMES SETTLERS WAY, ALONG SETTLERS WAY, INTO EASTERN BOULEVARD, LEFT INTO OSWALD PIROW STREET, RIGHT INTO TOP DECK CAPE TOWN RAILWAY STATION CAPE TOWN AND RETURN ALONG THE SAME ROUTE SUBJECT TO THE CONDITION THAT ON THE FORWARD JOURNEY NO PASSENGERS ARE PICKED-UP OR

VIA

SET DOWN AFTER THE VEHICLE HAS LEFT KHAYELITSHA AND ONLY DROPPED-OFF AT TÓP DECK CAPE TOWN RAILWAY STATION AND ON THE RETURN JOURNEY NO PASSENGERS BE PICKED-UP AFTER LEAVING TOP DECK CAPE TOWN RAILWAY STATION AND ONLY DROPPED-OFF AFTER REACHING KHAYELITSHA. LONG DISTANCE -EASTERN _____ E98 KHAYELITSHA -UMTATA ------FROM THE TAXI RANK AT THE TREK GARAGE IN LANSDOWNE ROAD KHAYELITSHA, LEFT INTO MEW WAY, LEFT ONTO R300, ONTO N1, ALONG N1 TO BEAUFORT WEST, INTO DONKIN STREET, RIGHT INTO VOORTREKKER STREET, INTO R61, ALONG R61 TO ABERDEEN, LEFT ONTO R57 TO GRAAFF REINET, THEN ALONG THE R61 TO QUUENSTOWN, RIGHT INTO ROBERSTON ROAD, RIGHT INTO CALDERWOOD STREET TO TAXI RANK IN CALDERWOOD STREET QUEENSTOWN, INTO R61 TO TAXI RANK IN UMTATA AND RETURN ALONG THE SAME ROUTE. L79 KHAYELITSHA -LADY FRERE _____ FROM TAXI RANK AT THE TREK GARAGE IN LANSDOWNE ROAD KHAYELITSHA, LEFT TNTO MEW WAY, LEFT ONTO R300, ONTO N1 ALONG N1 TO BEAUFORT WEST INTO DONKIN STREET, RIGHT INTO VOORTREKKER STREET, INTO R61, ALONG R61 TO ABERDEEN, LEFT ONTO R57 TO GRAAF REINET, THEN ALONG THE R61 TO QUEENSTOWN, STRAIGHT TO LADY FRERE AND 060 KHAYELITSHA -MDANTSANE _____ FROM KHAYELITSHA LEFT INTO MEW WAY, LEFT ONTO R300, RIGHT ONTO N1 ALONG Ν1 TO BEAUFORT WEST RIGHT ONTO R61 TO ABERDEEN, RIGHT ONTO R63 TO KEISKAMMAHOEK, PROCEED ALONG R352 TO TANDALA, LEFT ONTO N2 TO KING WILLIAMS TOWN, RIGHT INTO WELLINGTON STREET TO TAXI RANK IN KING WILLIAMS TOWN, MDANTSANE AND RETURN THE SAME ROUTE. 061 KHAYELITSHA -MDANTSANE _____ FROM KHAYELITSHA LEFTINTO MEW WAY ,RIGHT ONTO N2 ,PAST SOMERSET WEST, GRABOUW , CALEDON , SWELLENDAM , RIVERSDALE , GEORGE , KNYSNA , HUMANSDORP , PORT ELIZABETH , GRAHAMSTOWN , TO FISH RIVER NEAR PEDDIE AND RAY , TO KING WILLIAMS TOWN MDANTSANE AND RETURN THE SAME ROUTE. M44 KHAYELITSHA -MATATIELA _____ FROM THE TAXI RANK AT THE TREK GARAGE IN LANSDOWNE ROAD KHAYELITSHA, LEFT INTO MEW WAY, LEFT ONTO R300, ONTO N1 ALONG N1 TO BEAUFORT WEST, INTO DONKIN STREET, RIGHT INTO VOORTREKKER STREET, INTO R61 TO ABERDEEN, LEFT ONTO R57 TO GRAAF REINETT, LEFT ONTO N10 TO MIDDELBURG, LEFT ONTO R58 TO STEYNSBURG, MOLTENO, DORDRECHT, ELLIOT, INDWE, MACLEAR, MOUNT FLETCHER STRAIGHT TO MATATIELE AND RETURN THE SAME ROUTE. N89 KHAYELITSHA -CALA _____ FROM TAXI RANK AT THE TREK GARAGE IN LANSDOWNE ROAD KHAYELITSHA LEFT INTO MEW WAY ONTO R300, ONTO N1 ALONG N1 VIA BEAUFORT WEST INTO DONKIN STREET, RIGHT INTO VOORTREKKER ROAD STREET, INTO R61 ALONG R61 VIA ABERDEEN LEFT ONTO R57 VIA GRAAF REINET, LEFT ONTO N10 VIA MIDDLEBURG, LEFT ONTO R58

STEYNSBURG, MOLTENO, DORDRECHT, ELLIOT, INDWE TO CALA AND RETURN ALONG

THE SAME ROUTE. E20 KHAYELITSHA -TSOLO _____ FROM TAXI RANK AT THE TREK GARAGE KHAYELITSHA, INTO LANSDOWNE ROAD, LEFT INTO MEW WAY, LEFT ONTO N2, ALONG N2, LEFT ONTO R300 TOWARDS N1, ONTO N1.ALONG N1 TO RICHMOND, RIGHT ONTO R398, ALONG R398 TO MIDDELBURG, ONTO R56, ALONG R56 TO INDWE, RIGHT ONTO R396, ALONG R396 TO TAXI RANK AT TSOLO AND RETURN ALOONG THE SAME ROUTE. F61 KHAYELITSHA -TELLEBRIDGE _____ FROM TAXI RANK AT TREK GARAGE IN LANSDOWNE ROAD KHAYELITSHA, LEFT INTO MEW WAY, LEFT ONTO N2, ALONG N2 TO R300, ONTO R300 TO N1, ONTO N1 TO COLESBERG, RIGHT ONTO R58 TO LADY GREY, RIGHT ONTO R393 TO STERKSPRUIT ONTO PALMIET AT TELLE BRIDGE AND RETURN ALONG THE SAME ROUTE. L80 KHAYELITSHA -WILLOWVALE _____ FROM TAXI RANK AT THE TREK GARAGE IN LANSDOWNE ROAD KHAYELITSHA, LEFT INTO MEW WAY, LEFT ONTO R300, ONTO N1 ALONG N1 TO BEAUFORT WEST, INTO DONKIN STREET, RIGHT INTO VOORTREKKER STREET, INTO R61, ALONG R61 TO ABERDEEN, LEFT ONTO R57 TO GRAAFF REINET, THEN ALONG THE R61 TO QUEENSTOWN, COFIMVABA, TSOMO, NGQAMAKHWE, BUTTERWORTH, IDUTYWA STRAIGHT TO WILLOWVALE AND RETURN. 062 KHAYELITSHA -UMTATA _____ FROM KHAYELITSHA , LEFT ONTO R300 , ONTO N1 ALONG N1 TO BEAUFORT WEST . RIGHT INTO R61 TOWARDS GRAAF REINET , PEARSTON , THROUGH JANSENVILLE, SOMERSET EAST, ADELAIDE , FORT BEAUFORT , MADALA , ALICE , KING WILLIAMS TOWN, BISH , KOMGA, BUTTERWORTH , IDUTYWA , UMTATA AND RETURN THE SAME ROUTE. 063 KHAYELITSHA -QUEENSTOWN -------FROM KHAYELITSHA, LEFT ONTO R300 ONTO N1, ALONG N1 TO BEAUFORT WEST, RIGHT INTO R61 TOWARDS GRAAF REINET, PEARSTON, THROUGH JANSENVILLE, SOMERSET EAST ADELAIDE, FORT BEAUFORT, TURN LEFT SEYMOUR, SADA, WHITTLESEA, CATHCART QUEENSTOWN AND RETURN THE SAME ROUTE. P74 KHAYELITSHA - EAST LONDON ------FROM KHAYELITSHA , LEFT INTO MEW WAY, RIGHT ONTO N2 , PAST SOMERSET WEST, GRABOUW , CALEDON , SWELLENDAM , RIVERSDALE , GEORGE , KNYSNA , HUMANSDORP , PORT ELIZABETH , GRAHAMSTOWN , FORT BEAUFORT , ALICE , KING WILLIAMS TOWN , MDANTSANE TO EAST LONDON AND RETURN THE SAME ROUTE. ADDITIONAL AUTHORITY LONG DISTANCE _____ FROM KHAYELITSHA INTO MEW-WAY, RIGHT INTO N2 LEFT TO R300 ONTO N1 ALONG Ν1 TO LAINGSBURG, BEAUFORT WEST STRAIGHT INTO N1 THREE SISTER, TURN LEFT N12 VICTORIA WEST BRITSTOWN, HOPE TOWN, BLOEMHOF, KIMBERLEY, WARENTON, HOPSTAD,

VENTERSDORP, POTCHEFSTROOM, JOHANNESBURG STRAIGHT TO PRETORIA AND RETURN. OP.8246307. (2) MFIHLO ALFRED MAWETHU AM ID NO 6003075766087. (3) DISTRICT: WYNBERG. POSTAL ADDRESS: NO 71 KIPLING AVENUE, MANDALAY, MITCHELLS PLAIN, 7785 C/O CODETA - KHAYELITSHA CODETA KUWAIT RANK; SOLOMON, TSHUKU AVE; TRUST FUND OFFICE, SITE C; KHAYELITSHA, 7784. (4) ADDITIONAL AUTHORITY, PERMIT NO. 1788962/0 FROM MFIHLO ALFRED MAWETHU AM (22 X PASSENGERS, DISTRICT: WYNBERG). (5) 1 X 22 PASSENGERS. (6) THE CONVEYANCE OF TAXI PASSENGERS. (7) AUTHORITY: Permit No. 1788962/0 607 KHAYELITSHA - CAPE TOWN _____ FROM TAXI RANK AT SITE C, KHAYELITSHA, RIGHT INTO HOZA STREET, LEFT INTO LANSDOWNE ROAD TOWARDS MEW WAY, LEFT AT TRAFFIC SIGNAL AT MEW WAY, LEFT ONTO N2, PROCEED ALONG N2 WHICH BECOMES SETTLERS WAY, ALONG SETTLERS WAY, INTO EASTERN BOULEVARD, LEFT INTO OSWALD PIROW STREET, RIGHT INTO TOP DECK CAPE TOWN RAILWAY STATION CAPE TOWN AND RETURN ALONG THE SAME ROUTE SUBJECT TO THE CONDITION THAT ON THE FORWARD JOURNEY NO PASSENGERS ARE PICKED-UP OR SET DOWN AFTER THE VEHICLE HAS LEFT KHAYELITSHA AND ONLY DROPPED-OFF AT TOP DECK CAPE TOWN RAILWAY STATION AND ON THE RETURN JOURNEY NO PASSENGERS BE PICKED-UP AFTER LEAVING TOP DECK CAPE TOWN RAILWAY STATION AND ONLY DROPPED-OFF AFTER REACHING KHAYELITSHA. PICKED UP IN SEA POINT, 2) SUBJECT TO THE CONDITION THAT PASSENGERS ARE ONLY PICKED UP AT TOP DECK CAPE TOWN RAILWAY STATION ON THE RETURN JOURNEY AND 3) SUBJECT TO THE CONDITION THAT NO PASSENGERS ARE SET DOWN OR PICKED-UP ON WESTERN BOULEVARD. E79 KUWAIT - HARARE _____ FROM TAXI RANK IN SITE C KUWAIT, LEFT INTO SOLOMON TSHUKU STREET, LEFT TNTO MAPHONGWANA AVE, RIGHT INTO LANSDOWNE ROAD, INTO LUZUKO AND DRIFTSAND, INTO OLD FAURE ROAD, BACK INTO LANSDOWNE ROAD, RIGHT INTO MEW WAY, LEFT INTO PAMA ROAD, RIGHT INTO KUSANA ROAD, RIGHT INTO MAKABENI ROAD, LEFT INTO SPINE ROAD, LEFT INTO NTLAZANE ROAD, RIGHT INTO STEVE BIKO ROAD, LEFT INTO BUKWAYO ROAD, RIGHT INTO NCUMO ROAD, RIGHT INTO FUNZA STREET, INTO KUYASA, INTO WALTER SISULU ROAD, INTO MAKAYA OSCAR MPETHA, INTO TAMBO ROAD, INTO BATANDWA NDONDO ROAD TO HARARE AND RETURN ALONG THE SAME ROUTE. E80 KUWAIT - MAKAZA _____ FROM TAXI RANK IN SITE C KUWAIT, LEFT INTO SOLOMON TSHUKU STREET, LEFT INTO MAPHONGWANA AVE, RIGHT INTO LANSDOWNE ROAD, INTO LUZUKO AND DRIFTSAND, INTO OLD FAURE ROAD, BACK INTO LANSDOWNE ROAD, RIGHT INTO MEW WAY, LEFT INTO PAMA ROAD, RIGHT INTO KUSANA ROAD, RIGHT INTO MAKABENI ROAD, LEFT INTO SPINE ROAD, INTO LWANDLE DRIVE, INTO ALBERTINA SISULU, INTO MONGEZI ROAD, INTO LAWULO, RIGHT INTO LANSDOWNE ROAD, INTO TUTUAVE, RIGHT INTO LINDELA ROAD TO MAKAZA AND RETURN ALONG THE SAME ROUTE. E81 KUWAIT - MACASSAR

No. 35418 175

FROM TAXI RANK IN SITE C KUWAIT, RIGHT INTO SOLOMON TSHUKU STREET, LEFT INTO LANSDOWNE ROAD, RIGHT INTO MEW WAY, LEFT INTO PAMA ROAD, LEFT INTO BONGA DRIVE (M45), INTO SULANI DRIVE, INTO NYATHI AVE, INTO LANSDOWNE ROAD, RIGHT INTO FUKUTHA ROAD, INTO CEKECHA ROAD TO MACASSAR AND RETURN ALONG THE SAME ROUTE. E98 KHAYELITSHA - UMTATA _____ FROM THE TAXI RANK AT THE TREK GARAGE IN LANSDOWNE ROAD KHAYELITSHA, LEFT INTO MEW WAY, LEFT ONTO R300, ONTO N1, ALONG N1 TO BEAUFORT WEST, INTO DONKIN STREET, RIGHT INTO VOORTREKKER STREET, INTO R61, ALONG R61 TO ABERDEEN, LEFT ONTO R57 TO GRAAFF REINET, THEN ALONG THE R61 TO QUEENSTOWN, RIGHT INTO ROBERTSON ROAD, RIGHT INTO CALDERWOOD STREET TO TAXI RANK IN CALDERWOOD STREET QUEENSTOWN, INTO R61 TO TAXI RANK IN UMTATA AND RETURN ALONG THE SAME ROUTE. L79 KHAYELITSHA - LADY FRERE _____ FROM TAXI RANK AT THE TREK GARAGE IN LANSDOWNE ROAD KHAYELITSHA, LEFT TNTO MEW WAY, LEFT ONTO R300, ONTO N1 ALONG N1 TO BEAUFORT WEST INTO DONKIN STREET, RIGHT INTO VOORTREKKER STREET, INTO R61, ALONG R61 TO ABERDEEN, LEFT ONTO R57 TO GRAAF REINET, THEN ALONG THE R61 TO QUEENSTOWN, STRAIGHT TO LADY FRERE AND RETURN THE SAME ROUTE. 060 KHAYELITSHA - MDANTSANE _____ FROM KHAYELITSHA LEFT INTO MEW WAY LEFT ONTO R300, RIGHT ONTO N1 ALONG N1 TO BEAUFORT WEST RIGHT ONTO R61 TO ABERDEEN RIGHT ONTO R63 TO KIESKAMMAHOEK PROCEED ALONG R352 TO TANDALA LEFT ONTO N2 TO KING WILLIAMS TOWN RIGHT TNTO WELLINGTON STREET TO TAXI RANK IN KING WILLIAMS TOWN, MDANTSANE AND RETURN THE SAME ROUTE. 061 KHAYELITSHA - MDANTSANE _____ FROM KHAYELITHSA LEFT INTO MEW WAY RIGHT ONTO N2 PAST SOMERSET WEST, GRABOUW, CALEDON, SWELLENDAM, RIVERSDALE, GEORGE, KNYSNA, HUMANSDORP, PORT ELIZABETH, GRAHAMSTOWN TO FISH RIVER NEAR PEDDIE AND RAY TO KING WILLIAMS TOWN MDANTSANE AND RETURN THE SAME ROUTE. M44 KHAYELITSHA - MATATIELE _____ FROM THE TAXI RANK AT THE TREK GARAGE IN LANSDOWNE ROAD KHAYELITSHA, LEFT INTO MEW WAY, LEFT ONTO R300, ONTO N1 ALONG N1 TO BEAUFORT WEST, INTO DONKIN STREET, RIGHT INTO VOORTREKKER STREET, INTO R61 TO ABERDEEN, LEFT ONTO R57 TO GRAAF REINETT, LEFT ONTO N10 TO MIDDELBURG, LEFT ONTO R58 TO STEYNSBURG, MOLTENO, DORDRECHT, ELLIOT, INDWE, MACLEAR, MOUNT FLETCHER STRAIGHT TO MATATIELE AND RETURN THE SAME ROUTE. N89 KHAYELITSHA - CALA _____ FROM TAXI RANK AT THE TREK GARAGE IN LANSDOWNE ROAD KHAYELITSHA LEFT INTO

FROM TAXI RANK AT THE TREK GARAGE IN LANSDOWNE ROAD RHAYELITSHA LEFT INTO MEW WAY ONTO R300, ONTO N1 ALONG N1 VIA BEAUFORT WEST INTO DONKIN STREET, RIGHT INTO VOORTREKKER ROAD STREET, INTO R61 ALONG R61 VIA ABERDEEN LEFT ONTO R57 VIA GRAAF REINET, LEFT ONTO N10 VIA MIDDLEBURG, LEFT ONTO R58 VIA

STEYNSBURG, MOLTENO, DORDRECHT, ELLIOT, INDWE TO CALA AND RETURN ALONG THE SAME ROUTE. E20 KHAYELITHSA - TSOLO _____ FROM TAXI RANK AT THE TREK GARAGE KHAYELITSHA, INTO LANSDOWNE ROAD, LEFT INTO MEW WAY, LEFT ONTO N2, ALONG N2, LEFT ONTO R300 TOWARDS N1, ONTO N1, ALONG N1 TO RICHMOND, RIGHT ONTO R398, ALONG R398 TO MIDDELBURG, ONTO R56, ALONG R56 TO INDWE, RIGHT ONTO R396, ALONG R396 TO TAXI RANK AT TSOLO AND RETURN ALONG THE SAME ROUTE. F61 KHAYELITHSA - TELLE BRIDGE _____ FROM TAXI RANK AT TREK GARAGE IN LANSDOWNE ROAD KHAYELITSHA, LEFT INTO MEW WAY, LEFT ONTO N2, ALONG N2 TO R300, ONTO R300 TO N1, ONTO N1 TO COLESBERG, RIGHT ONTO R58 TO LADY GREY, RIGHT ONTO R393 TO STERKSPRUIT ONTO PALMIET ΑТ TELLE BRIDGE AND RETURN ALONG THE SAME ROUTE. 062 KHAYELITSHA - UMTATA _____ FROM KHAYELITSHA ,LEFT ONTO R300 ,ONTO N1 ALONG N1 TO BEAUFORT WEST , RIGHT INTO R61 TOWARDS GRAAF REINET , PEARSTON , THROUGH JANSENVILLE, SOMERSET EAST, ADELAIDE , FORT BEAUFORT , MADALA , ALICE , KING WILLIAMS TOWN , BISHO , KOMGA ,BUTTERWORTH , IDUTYWA , UMTATA AND RETURN THE SAME ROUTE. 063 KHAYELITHSA - QUEENSTOWN _____ FROM KHAYELITSHA LEFT ONTO R300 ONTO N1 ALONG N1 TO BEAUFORT WEST RIGHT ONTO R61 TOWARDS GRAAF REINET, PEARSTON, THROUGH JANSENVILLE, SOMERSET EAST, ADELAIDE, FORT BEAUFORT TURN LEFT SEYMOUR, SADA, WHITTLESEA, CARTHCAT, QUEENSTOWN AND RETURN THE SAME ROUTE. 064 KHAYELITSHA - EAST LONDON FROM KHAYELITSHA ,LEFT INTO MEW WAY, RIGHT ONTO N2 ,PAST SOMERSET WEST , GRABOUW , CALEDON , SWELLENDAM , RIVERSDALE , GEORGE , KNYSNA , HUMANSDORP , PORT ELIZABETH , GRAHAMSTOWN , FORT BEAUFORT , ALICE , KING WILLIAMS TOWN , MDANTSANE TO EAST LONDON AND RETURN THE SAME ROUTE. L80 KHAYELITSHA - WILLOWVALE FROM TAXI RANK AT THE TREK GARAGE IN LANSDOWNE ROAD KHAYELITSHA, LEFT INTO MEW WAY, LEFT ONTO R300, ONTO N1 ALONG N1 TO BEAUFORT WEST, INTO DONKIN STREET, RIGHT INTO VOORTREKKER STREET, INTO R61, ALONG R61 TO ABERDEEN, LEFT ONTO R57 TO GRAAFF REINET, THEN ALONG THE R61 TO QUEENSTOWN, COFIMVABA, TSOMO, NGQAMAKHWE, BUTTERWORTH, IDUTYWA STRAIGHT TO WILLOWVALE AND RETURN. ADDITIONAL AUTHORITY _____. LONG DISTANCE _____ FROM KHAYELITSHA INTO MEW-WAY, RIGHT INTO N2 LEFT TO R300 ONTO N1 ALONG Ν1 TO LAINGSBURG, BEAUFORT WEST STRAIGHT INTO N1 THREE SISTER, TURN LEFT N12

VICTORIA WEST BRITSTOWN, HOPE TOWN, BLOEMHOF, KIMBERLEY, WARENTON, HOPSTAD, VENTERSDORP, POTCHEFSTROOM, JOHANNESBURG STRAIGHT TO PRETORIA AND RETURN. 8246310. (2) MFIHLO ALFRED MAWETHU AM ID NO 6003075766087. (3) DISTRICT: WYNBERG. POSTAL ADDRESS: NO 71 KIPLING AVENUE, MANDALAY, MITCHELLS PLAIN, 7785 C/O CODETA - KHAYELITSHA CODETA KUWAIT RANK; SOLOMON, TSHUKU AVE; TRUST FUND OFFICE, SITE C; KHAYELITSHA, 7784. (4) ADDITIONAL AUTHORITY, PERMIT NO. 603704/4 FROM MFIHLO ALFRED MAWETHU AM (15 X PASSENGERS, DISTRICT: WYNBERG). (5) 1 X 15 PASSENGERS. (6) THE CONVEYANCE OF TAXI PASSENGERS. (7) AUTHORITY: Permit No. 603704/4 473 KHAYELITSHA - SEA POINT FROM TAXI RANK AT SITE C KHAYELITSHA, LEFT INTO LANSDOWNE ROAD TOWARDS MEW WAY, LEFT AT TRAFFIC SIGNAL AT MEW WAY, LEFT ONTO N2, PROCEED ALONG N2 WHICH BECOMES SETTLERS WAY, ALONG SETTLERS WAY, EASTERN BOULEVARD, INTO TABLE BAY BOULEVARD, RIGHT INTO WESTERN BOULEVARD, ALONG WESTERN BOULEVARD, LEFT INTO ASHSTEAD ROAD, RIGHT INTO MAIN ROAD TO REGENT STREET, RIGHT INTO QUEENS ROAD SEA POINT AND RETURN AS FOLLOWS: INTO REGENT STREET, INTO MAIN ROAD, ALONG MAIN ROAD WHICH BECOMES SOMERSET ROAD, LEFT INTO BUITENGRACHT STREET, RIGHT INTO HANS STRIJDOM AVE, LEFT INTO HEERENGRACHT, RIGHT INTO HERTZOG BOULEVARD, RIGHT INTO OSWALD PIROW STREET, RIGHT INTO TOP DECK CAPE TOWN RAILWAY STATION, LEFT INTO OSWALD PIROW STREET, RIGHT INTO EASTERN BOULEVARD, SETTLERS WAY, N2, MEW WAY, LANSDOWNE ROAD TO SITE C KHAYELITSHA, SUBJECT TO THE FOLLOWING CONDITIONS: 1) THAT PASSENGERS ARE NOT PICKED UP IN SEA POINT, 2) SUBJECT TO THE CONDITION THAT PASSENGERS ARE ONLY PICKED UP AT TOP DECK CAPE TOWN RAILWAY STATION ON THE RETURN JOURNEY AND 3) SUBJECT TO THE CONDITION THAT NO PASSENGERS ARE SET DOWN OR PICKED-UP ON WESTERN BOULEVARD. 537 KHAYELITSHA - EAST LONDON FROM THE TREK GARAGE IN LANSDOWNE ROAD KHAYELITSHA, LEFT INTO MEW WAY, LEFT ONTO N2, LEFT ONTO R300, ONTO N1, ALONG N1 UNTIL BEAUFORT WEST, RIGHT INTO R61, ALONG R61 TOWARDS GRAFF REINETTE, TURN RIGHT TO PORT ELIZABETH, THROUGH JANSENVILLE, SOMERSET EAST, ADELAIDE, FORT BEUAFORT, MADALA, ALICE, KING WILLIAMS TOWN TO EAST LONDON AND RETURN ALONG THE SAME ROUTE. E20 KHAYELITSHA - TSOLO

FROM TAXI RANK AT THE TREK GARAGE KHAYELITSHA, INTO LANSDOWNE ROAD, LEFT INTO MEW WAY, LEFT ONTO N2, ALONG N2, LEFT ONTO R300 TOWARDS N1, ONTO N1,ALONG N1 TO RICHMOND, RIGHT ONTO R398, ALONG R398 TO MIDDELBURG, ONTO R56, ALONG R56 TO INDWE, RIGHT ONTO R396, ALONG R396 TO TAXI RANK AT TSOLO AND RETURN ALONG THE SAME ROUTE. WITHIN THE BOUNDARIES OF KHAYELITSHA. ADDITIONAL AUTHORITY

```
LONG DISTANCE
```

FROM KHAYELITSHA INTO MEW-WAY, RIGHT INTO N2 LEFT TO R300 ONTO N1 ALONG N1

TO LAINGSBURG, BEAUFORD WEST STRAIGHT INTO N1 THREE SISTER, TURN LEFT N12 VICTORIA WEST BRITSTOWN, HOPE TOWN, BLOEMHOF, KIMBERLEY, WARENTON, HOPSTAD, VENTERSDORP, POTCHESTROOM, JOHANNESBURG STRAIGHT TO PRETORIA AND RETURN. OP.8246311. (2) ZISILE RUSHMAN R ID NO 5206255262089. (3) DISTRICT: WYNBERG. POSTAL ADDRESS: Y725 SITE B, KHAYELITSHA, KHAYELITSHA, 7784 C/O CODETA - KHAYELITSHA CODETA KUWAIT RANK; SOLOMON, TSHUKU AVE; TRUST FUND OFFICE, SITE C; KHAYELITSHA, 7784. (4) ADDITIONAL AUTHORITY, PERMIT NO. 521248/6 FROM ZISILE RUSHMAN R (14 X PASSENGERS, DISTRICT: WYNBERG). (5) 1 X 14 PASSENGERS. (6) THE CONVEYANCE OF TAXI PASSENGERS. (7) AUTHORITY: Permit No. 521248/6 473 KHAYELITSHA - SEA POINT FROM TAXI RANK AT SITE C KHAYELITSHA, LEFT INTO LANSDOWNE ROAD TOWARDS MEW WAY, LEFT AT TRAFFIC SIGNAL AT MEW WAY, LEFT ONTO N2, PROCEED ALONG N2 WHICH BECOMES SETTLERS WAY, ALONG SETTLERS WAY, EASTERN BOULEVARD, INTO TABLE BAY BOULEVARD, RIGHT INTO WESTERN BOULEVARD, ALONG WESTERN BOULEVARD, LEFT INTO ASHSTEAD ROAD, RIGHT INTO MAIN ROAD TO REGENT STREET, RIGHT INTO QUEENS ROAD SEA POINT AND RETURN AS FOLLOWS: INTO REGENT STREET, INTO MAIN ROAD, ALONG MAIN ROAD WHICH BECOMES SOMERSET ROAD, LEFT INTO BUITENGRACHT STREET, RIGHT INTO HANS STRIJDOM AVE, LEFT INTO HEERENGRACHT, RIGHT INTO HERTZOG BOULEVARD, RIGHT INTO OSWALD PIROW STREET, RIGHT INTO TOP DECK CAPE TOWN RAILWAY STATION, LEFT INTO OSWALD PIROW STREET, RIGHT INTO EASTERN BOULEVARD, SETTLERS WAY, N2, MEW WAY, LANSDOWNE ROAD TO SITE C KHAYELITSHA, SUBJECT TO THE CONDITION THAT PASSENGERS ARE NOT PICKED UP IN SEA POINT AND SUBJECT FRUTHER TO THE CONDITION THAT PASSENGERS ARE ONLY PICKED UP AT TOP DECK CAPE TOWN RAILWAY STATION ON THE RETURN JOURNEY. 607 - KHAYELITSHA - CAPE TOWN FROM TAXI RANK AT SITE C KHAYELITHSA, RIGHT INTO HOZA STREET, LEFT INTO LANSDOWNE ROAD TOWARDS MEW WAY, LEFT AT TRAFFIC SIGNAL AT MEW WAY, LEFT ONTO N2, PROCEED ALONG N2 WHICH BECOMES SETTLERS WAY, ALONG SETTLERS WAY, INTO EASTERN BOULEVARD, LEFT INTO OSWALD PIROW STREET, RIGHT INTO TOP DECK CAPE TOWN RAILWAY STATION CAPE TOWN AND RETURN ALONG THE SAME ROUTE. D27 - KHAYELITSHA - SEA POINT FROM TAXI RANK AT SITE C KHAYELITSHA, LEFT INTO LANSDOWNE ROAD, LEFT INTO MEW WAY, LEFT ONTO N2, PROCEED ALONG N2 WHICH BECOMES SETTLERS WAY, ALONG SETTLERS WAY, INTO EASTERN BOULEVARD, INTO TABLE BAY BOULEVARD, INTO BUITENGRACHT STREET, RIGHT INTO SOMERSET ROAD, ALONG MAIN ROAD, INTO REGENT STREET SEA POINT AND RETURN AS FOLLOWS: INTO REGENT STREET, INTO MAIN ROAD, INTO SOMERSET ROAD, LEFT INTO BUITENGRACHT STREET, RIGHT INTO HANS STRIJDOM AVE, LEFT INTO HEERENGRACHT ROAD, RIGHT INTO HERTZOG BOULEVARD, RIGHT INTO OSWALD PIROW STREET, RIGHT INTO TOP DECK CAPE TOWN RAILWAY STATION, CAPE TOWN, LEFT INTO OSWALD PIROW STREET, RIGHT INTO EASTERN BOULEVARD, INTO SETTLERS WAY, INTO MEW WAY, INTO LANSDOWNE ROAD TO TAXI RANK AT SITE C KHAYELITSHA SUBJECT TO THE FOLLOWING CONDITIONS: (1) THAT PASSENGERS ARE NOT PICKED UP IN SEA POINT; (2) SUBJECT TO THE CONDITION

THAT PASSENGERS ARE ONLY PICKED UP AT TOP DECK CAPE TOWN RAILWAY STATION ON THE RETURN JOURNEY AND (3) SUBJECT TO THE CONDITION THAT NO PASSENGERS ARE SET DOWN OR PICKED-UP ON WESTERN BOULEVARD. 536 - KHAYELITSHA - UMTATA FROM THE TREK GARAGE IN LANSDOWNE ROAD KHAYELITSHA, LEFT INTO MEW WAY, LEFT ONTO N2, LEFT ONTO R300, ONTO N1, ALONG N1 UNTIL BEAUFORT WEST, RIGHT INTO R61, ALONG R61 UNTIL UMTATA, R61 BECOMES MAIN ROAD UMTATA TO TAXI RANK IN MAIN ROAD UMTATA AND RETURN ALONG THE SAME ROUTE SUBJECT TO THE CONDITION THAT NO PERSONS MAY BE PICKED UP ON THE FORWARD JOURNEY AFTER LEAVING KHAYELITSHA AND ON THE RETURN JOURNEY NO PERSONS MAY BE SET DOWN BEFORE REACHING KHAYELITSHA. E97 - KHAYELITSHA - MDANTSANE FROM TAXI RANK AT THE TREK GARAGE IN KHAYELITSHA, INTO LANSDOWNE ROAD, LEFT INTO MEW WAY, RIGHT ONTO N2, ALONG N2 TO PORT ELIZABETH, INTO R72, ALONG R72 TO TAXI RANK IN MDANTSANE AND RETURN ALONG THE SAME ROUTE SUBJECT TO THE CONDITION THAT ON THE FORWARD JOURNEY NO PASSENGERS ARE PICKED UP AFTER LEAVING KHAYELITSHA AND ON THE RETURN JOURNEY NO PASSENGERS ARE DROPPED-OFF BEFORE REACHING KHAYELITSHA. E99 - KHAYELITSHA - MDANTSANE FROM THE TREK GARAGE IN LANSDOWNE ROAD KHAYELITSHA, LEFT INTO MEW WAY, LEFT ONTO N2, LEFT ONTO R300, ONTO N1, ALONG N1 TO BEAUFORT WES, RIGHT INTO R61, ALONG R61 TOWARDS GRAAFF-REINET, TURN RIGHT TO PORT ELIZABETH, THROUGH JANSENVILLE, SOMERSET EAST, ADELAIDE, FORT BEAUFORT, MADALA, ALICE, KING WILLIAMS TOWN TO MDANTSANE AND RETURN ALONG THE SAME ROUTE SUBJECT TO THE CONDITION THAT ON THE FORWARD JOURNEY NO PASSENGERS ARE PICKED UP AFTER LEAVING KHAYELITSHA AND ON THE RETURN JOURNEY NO PASSENGERS ARE DROPPED-OFF BEFORE REACHING KHAYELITSHA. ADDITIONAL AUTHORITY _____ L80 KHAYELITSHA - WILLOWVALE _____ FROM TAXI RANK AT THE TREK GARAGE IN LANSDOWNE ROAD KHAYELITSHA, LEFT TNTO MEW WAY, LEFT ONTO R300, ONTO N1 ALONG N1 TO BEAUFORT WEST, INTO DONKIN STREET, RIGHT INTO VOORTREKKER STREET, INTO R61, ALONG R61 TO ABERDEEN, LEFT ONTO R57 TO GRAAFF REINET, THEN ALONG THE R61 TO QUEENSTOWN, COFIMVABA, TSOMO, NGQAMAKHWE, BUTTERWORTH, IDUTYWA STRAIGHT TO WILLOWVALE AND RETURN. 537 KHAYELITSHA - EAST LONDON FROM THE TREK GARAGE IN LANSDOWNE ROAD KHAYELITSHA, LEFT INTO MEW WAY, LEFT ONTO N2, LEFT ONTO R300, ONTO N1, ALONG N1 UNTIL BEAUFORT WEST, RIGHT TNTO R61, ALONG R61 TOWARDS GRAAFF REINETTE, TURN RIGHT TO PORT ELIZABETH, THROUGH JANSENVILLE, SOMERSET EAST, ADELAIDE, FORT BEAUFORT, MADALA, ALICE. KING WILLIAMS TOWN TO EAST LONDON AND RETURN ALONG THE SAME ROUTE.

180 No. 35418

C38 KHAYELITSHA - QUEENSTOWN ------FROM THE TAXI RANK AT THE TREK GARAGE IN LANSDOWNE ROAD KHAYELITSHA, LEFT INTO MEW WAY, LEFT ONTO R300, ONTO N1, ALONG N1 TO BEAUFORT WEST, INTO DONKIN STREET, RIGHT INTO VOORTREKKER STREET, INTO R61, ALONG R61 TO ABERDEEN, LEFT ONTO R57 TO GRAAFF REINET, THEN ALONG THE R61 TO OUEENSTOWN, RIGHT INTO ROBERTSON ROAD, RIGHT INTO CALDERWOOD STREET TO TAXI RANK IN CALDERWOOD STREET QUEENSTOWN AND RETURN ALONG THE SAME ROUTE. F55 KHAYELITSHA - KING WILLIAMSTOWN ------FROM TAXI RANK AT THE TREK GARAGE IN KHAYELITSHA, INTO LANSDOWNE ROAD, LEFT INTO MEW WAY, RIGHT ONTO N2, ALONG N2 TO KING WILLIAMSTOWN AND RETURN ALONG THE SAME ROUTE. L79 KHAYELITSHA - LADY FRERE FROM TAXI RANK AT THE TREK GARAGE IN LANSDOWNE ROAD KHAYELITSHA, LEFT TNTO MEW WAY, LEFT ONTO R300, ONTO N1 ALONG N1 TO BEAUFORT WEST INTO DONKIN STREET, RIGHT INTO VOORTREKKER STREET, INTO R61, ALONG R61 TO ABERDEEN, LEFT ONTO R57 TO GRAAF REINET, THEN ALONG THE R61 TO QUEENSTOWN, STRAIGHT TO LADY FRERE AND RETURN THE SAME ROUTE. E9 KHAYELITSHA - EAST LONDON _____ FROM TAXI RANK AT THE TREK GARAGE IN KHAYELITSHA, INTO LANSDOWNE ROAD, LEFT INTO MEW WAY, RIGHT ONTO N2, ALONG N2 TO KING WILLIAMSTOWN, ALONG N2 TO THE AMALINDA OFF-RAMP IN EAST LONDON, PROCEED ALONG THE OFF-RAMP TO THE STOP STREET, TURN RIGHT INTO VOORTREKKER ROAD AND PROCEED ALONG VOORTREKKER road WHICH BECOMES AMALINDA MAIN ROAD TO THE FRERE HOSPITAL, TURN RIGHT INTO LENNOX ROAD AND PROCEED TO THE 4 WAY STOP AT THE ORIENTAL PLAZA, PROCEED ALONG MILNER ROAD TO THE STOP STREET, TURN RIGHT INTO ST. JOHN'S ROAD TO THE ROBOT, THEN TURN LEFT INTO NORTH WEST EXPRESS WAY, PROCEED ALONG NORTH WEST EXPRESS WAY WHICH BECOMES BUFFALO STREET, TURN INTO EAST LONDON TAXI CITY RANK AND RETURN. E98 KHAYELITSHA - UMTATA _____ FROM THE TAXI RANK AT THE TREK GARAGE IN LANSDOWNE ROAD KHAYELITSHA, LEFT INTO MEW WAY, LEFT ONTO R300, ONTO N1, ALONG N1 TO BEAUFORT WEST, INTO DONKIN STREET, RIGHT INTO VOORTREKKER STREET, INTO R61, ALONG R61 TO ABERDEEN, LEFT ONTO R57 TO GRAAFF REINET, THEN ALONG THE R61 TO QUEENSTOWN, RIGHT INTO ROBERTSON ROAD, RIGHT INTO CALDERWOOD STREET TO TAXI RANK IN CALDERWOOD STREET QUEENSTOWN, INTO R61 TO TAXI RANK IN UMTATA AND RETURN ALONG THE SAME ROUTE. 060 KHAYELITSHA - MDANTSANE _____ FROM KHAYELITSHA LEFT INTO MEW WAY, LEFT ONTO R300, RIGHT ONTO N1 ALONG N1 TO BEAUFORT WEST RIGHT ONTO R61 TO ABERDEEN, RIGHT ONTO R63 TO KEISKAMMAHOEK, PROCEED ALONG R352 TO TANDALA, LEFT ONTO N2 TO KING WILLIAMS TOWN, RIGHT INTO WELLINGTON STREET TO TAXI RANK IN KING WILLIAMS TOWN,

MDANTSANE AND RETURN THE SAME ROUTE. 061 KHAYELITSHA - MDANTSANE _____ FROM KHAYELITSHA LEFT INTO MEW WAY, RIGHT ONTO N2, PAST SOMERSET WEST, GRABOUW, CALEDON, SWELLENDAM, RIVERSDALE, GEORGE, KNYSNA, HUMANSDORP, PORT ELIZABETH, GRAHAMSTOWN TO FISH RIVER NEAR PEDDIE AND RAY TO KING WILLIAMS TOWN MDANTSANE AND RETURN THE SAME ROUTE. M51 KHAYELITSHA - MATATIELE _____ FROM TAXI RANK AT THE TREK GARAGE IN LANSDOWNE ROAD KHAYELITSHA, LEFT INTO MEW-WAY, LEFT ONTO R300, ONTO N1 ALONG N1 TO BEAUFORT WEST, INTO DONKIN STREET, RIGHT INTO VOORTREKKER STREET, INTO R61 TO ABERDEEN, LEFT ONTO R57 TO GRAAF REINET, LEFT ONTO N10 TO MIDDELBURG, LEFT ONTO R58 TO STEYNSBURG, MOLTENO, DORDRECHT, ELLIOT, INDWE, MACLAER, MOUNT FLETCHER STRAIGHT TO MATATIELE AND RETURN THE SAME ROUTE. E20 KHAYELITSHA - TSOLO _____ FROM TAXI RANK AT THE TREK GARAGE KHAYELITSHA, INTO LANSDOWNE ROAD, LEFT INTO MEW WAY, LEFT ONTO N2, ALONG N2, LEFT ONTO R300 TOWARDS N1, ONTO N1, ALONG N1 TO RICHMOND, RIGHT ONTO R398, ALONG R398 TO MIDDELBURG, ONTO R56, ALONG R56 TO INDWE, RIGHT ONTO R396, ALONG R396 TO TAXI RANK AT TSOLO AND RETURN ALONG THE SAME ROUTE. F61 KHAYELITSHA - TELLE BRIDGE _____ FROM TAXI RANK AT TREK GARAGE IN LANSDOWNE ROAD KHAYELITSHA, LEFT INTO MEW WAY, LEFT ONTO N2, ALONG N2 TO R300, ONTO R300 TO N1, ONTO N1 TO COLESBERG, RIGHT ONTO R58 TO LADY GREY, RIGHT ONTO R393 TO STERKSPRUIT ONTO PALMIET AΤ TELLE BRIDGE AND RETURN ALONG THE SAME ROUTE. KHAYELITSHA - EAST LONDON _____ FROM KHAYELITSHA, LEFT ONTO R300, ONTO N1, ALONG N1, TO BEAUFORT WEST, RIGHT INTO R61 TOWARDS GRAAF REINET, PEASTON, THROUGH JANSENVILLE, SOMERSET, BISHO, MDANTSANE, EAST LONDON AND RETURN THE SAME ROUTE. KHAYELITSHA - JOHNANNESBURG _____ FROM KHAYELITSHA INTO MEW WAY, RIGHT INTO N2 LEFT TO R300 ONTO N1 ALONG Ν1 TO LAINGSBURG, BEAUFORT WEST STRAIGHT INTO N1, THREE SISTER, TURN LEFT N12 VICTORIA WEST BRITSTOWN, HOPE TOWN, BLOEMHOF, KIMBERLEY, WARRENTON, HOPSTAD, VENTERSDORP, POTCHEFSTROOM, JOHANNESBURG AND RETURN. OP.8246313. (2) MKOKO ANDILE STANFORD AS ID NO 5908085804085. (3) DISTRICT: WYNBERG. POSTAL ADDRESS: 7 HEATHER STREET, MANDALAY, 7785 C/O CODETA - KHAYELITSHA CODETA KUWAIT RANK; SOLOMON, TSHUKU AVE; TRUST FUND OFFICE, SITE C; KHAYELITSHA, 7784. (4) ADDITIONAL AUTHORITY, PERMIT NO. 1789537/0 FROM MKOKO ANDILE STANFORD AS (14 X PASSENGERS, DISTRICT: WYNBERG). (5) 1 X 14 PASSENGERS. (6) THE CONVEYANCE OF TAXI PASSENGERS. (7) AUTHORITY:

Permit No. 1789537/0

607 KHAYELITSHA - CAPE TOWN

_____.

FROM TAXI RANK AT SITE C, KHAYELITSHA, RIGHT INTO HOZA STREET, LEFT INTO LANSDOWNE ROAD TOWARDS MEW WAY, LEFT AT TRAFFIC SIGNAL AT MEW WAY, LEFT ONTO N2, PROCEED ALONG N2 WHICH BECOMES SETTLERS WAY, ALONG SETTLERS WAY, INTO EASTERN BOULEVARD, LEFT INTO OSWALD PIROW STREET, RIGHT INTO TOP DECK CAPE TOWN RAILWAY STATION CAPE TOWN AND RETURN ALONG THE SAME ROUTE SUBJECT TO THE CONDITION THAT ON THE FORWARD JOURNEY NO PASSENGERS ARE PICKED-UP OR SET DOWN AFTER THE VEHICLE HAS LEFT KHAYELITSHA AND ONLY DROPPED-OFF AT TOP DECK CAPE TOWN RAILWAY STATION AND ON THE RETURN JOURNEY NO PASSENGERS BE PICKED-UP AFTER LEAVING TOP DECK CAPE TOWN RAILWAY STATION AND ONLYDROPPED-OFF AFTER REACHING. E79 KUWAIT - HARARE _____ FROM TAXI RANK IN SITE C KUWAIT, LEFT INTO SOLOMON TSHUKU STREET, LEFT TNTO MAPHONGWANA AVE, RIGHT INTO LANSDOWNE ROAD, INTO LUZUKO AND DRIFTSAND, INTO OLD FAURE ROAD, BACK INTO LANSDOWNE ROAD, RIGHT INTO MEW WAY, LEFT INTO PAMA ROAD, RIGHT INTO KUSANA ROAD, RIGHT INTO MAKABENI ROAD, LEFT INTO SPINE ROAD, LEFT INTO NTLAZANE ROAD, RIGHT INTO STEVE BIKO ROAD, LEFT INTO BUKWAYO ROAD, RIGHT INTO NCUMO ROAD, RIGHT INTO FUNZA STREET, INTO KUYASA, INTO WALTER SISULU ROAD, INTO MAKAYA OSCAR MPETHA, INTO TAMBO ROAD, INTO BATANDWA NDONDO ROAD TO HARARE AND RETURN ALONG THE SAME ROUTE. E80 KUWAIT - MAKAYA FROM TAXI RANK IN SITE C KUWAIT, LEFT INTO SOLOMON TSHUKU STREET, LEFT INTO MAPHONGWANA AVE, RIGHT INTO LANSDOWNE ROAD, INTO LUZUKO AND DRIFTSAND, TNTO OLD FAURE ROAD, BACK INTO LANSDOWNE ROAD, RIGHT INTO MEW WAY, LEFT INTO PAMA ROAD, RIGHT INTO KUSANA ROAD, RIGHT INTO MAKABENI ROAD, LEFT INTO SPINE ROAD, INTO LWANDLE DRIVE, INTO ALBERTINA SISULU, INTO MONGEZI ROAD, INTO LAWULO, RIGHT INTO LANSDOWNE ROAD, INTO TUTUAVE, RIGHT INTO LINDELA ROAD TO MAKAZA AND RETURN ALONG THE SAME ROUTE. E81 KUWAIT - MACASSAR _____ FROM TAXI RANK IN SITE CKUWAIT, RIGHT INTO SOLOMON TSHUKU STREET, LEFT INTO LANSDOWNE ROAD, RIGHT INTOMEW WAY, LEFT INTO PAMA ROAD, LEFT INTO BONGA DRIVE (M45), INTO SULANI DRIVE, INTO NYATHI AVE, INTO LANSDOWNE ROAD, RIGHT INTO FUKUTHA ROAD, INTO CEKECHA ROAD TO MACASSAR AND RETURN ALONG ADDITIONAL AUTHORITY _____ E98-KHAYELITSHA - UMTATA _____ FROM THE TAXI RANK AT THE TREK GARAGE IN LANSDOWNE ROAD KHAYELITSHA, LEFT INTO MEW WAY, LEFT ONTO R300, ONTO N1, ALONG N1 TO BEAUFORT WEST, INTO DONKIN STREET, RIGHT INTO VOORTREKKER STREET, INTO R61, ALONG R61 TO ABERDEEN, LEFT ONTO R57 TO GRAAFF REINET, THEN ALONG THE R61 TO QUEENSTOWN,

RIGHT INTO ROBERTSON ROAD, RIGHT INTO CALDERWOOD STREET TO TAXI RANK IN CALDERWOOD STREET QUEENSTOWN, INTO R61 TO TAXI RANK IN UMTATA AND RETURN

ALONG THE SAME ROUTE. 060-KHAYELITSHA - MDANTSANE _____ FROM KHAYELITSHA LEFT INTO MEW WAY, LEFT ONTO R300, RIGHT ONTO N1 ALONG Ν1 TO BEAUFORT WEST RIGHT ONTO R61 TO ABERDEEN, RIGHT ONTO R63 TO KEISKAMMAHOEK, PROCEED ALONG R352 TO TANDALA, LEFT ONTO N2 TO KING WILLIAMS TOWN, RIGHT INTO WELLINGTON STREET TO TAXI RANK IN KING WILLIAMS TOWN, MDANTSANE AND RETURN THE SAME ROUTE. 061-KHAYELITSHA - MDANTSANE _____ FROM KHAYELITSHA LEFT INTO MEW WAY, RIGHT ONTO N2, PAST SOMERSET WEST, GRABOUW, CALEDON, SWELLENDAM, RIVERSDALE, GEORGE, KNYSNA, HUMANSDORP, PORT ELIZABETH, GRAHAMSTOWN TO FISH RIVER NEAR PEDDIE AND RAY TO KING WILLIAMS TOWN MDANTSANE AND RETURN THE SAME ROUTE. E97-KHAYELITSHA - MDANTSANE FROM TAXI RANK AT THE TREK GARAGE IN KHAYELITSHA, INTO LANSDOWNE ROAD, LEFT INTO MEW WAY, RIGHT ONTO N2, ALONG N2 TO PORT ELIZABETH, INTO R72, ALONG R72 TO TAXI RANK IN MDANTSANE AND RETURN ALONG THE SAME ROUTE SUBJECT TO THE CONDITION THAT ON THE FORWARD JOURNEY NO PASSENGERS ARE PICKED -UP AFTER LEAVING KHAYELITSHA AND ON THE RETURN JOURNEY NO PASSENGERS ARE DROPPED-OFF BEFORE REACHING KHAYELITSHA. M51-KHAYELITSHA - MATATIELE _____ FROM TAXI RANK AT THE TREK GARAGE IN LANSDOWNE ROAD KHAYELITSHA, LEFT TNTO MEW-WAY, LEFT ONTO R300, ONTO N1 ALONG N1 TO BEAUFORT WEST, INTO DONKIN STREET, RIGHT INTO VOORTREKKER STREET, INTO R61 TO ABERDEEN, LEFT ONTO R57 TO GRAAF REINET, LEFT ONTO N10 TO MIDDELBURG, LEFT ONTO R58 TO STEYNSBURG, MOLTENO, DORDRECHT, ELLIOT, INDWE, MACLAER, MOUNT FLETCHER STRAIGHT TO MATATIELE AND RETURN THE SAME ROUTE. E20-KHAYELITSHA - TSOLO _____ FROM TAXI RANK AT THE TREK GARAGE KHAYELITSHA, INTO LANSDOWNE ROAD, LEFT INTO MEW WAY, LEFT ONTO N2, ALONG N2, LEFT ONTO R300 TOWARDS N1, ONTO N1, ALONG N1 TO RICHMOND, RIGHT ONTO R398, ALONG R398 TO MIDDELBURG, ONTO R56, ALONG R56 TO INDWE, RIGHT ONTO R396, ALONG R396 TO TAXI RANK AT TSOLO AND RETURN ALONG THE SAME ROUTE. F61-KHAYELITSHA - TELLE BRIDGE _____ FROM TAXI RANK AT TREK GARAGE IN LANSDOWNE ROAD KHAYELITSHA, LEFT INTO MEW WAY, LEFT ONTO N2, ALONG N2 TO R300, ONTO R300 TO N1, ONTO N1 TO COLESBERG, RIGHT ONTO R58 TO LADY GREY, RIGHT ONTO R393 TO STERKSPRUIT ONTO PALMIET AT TELLE BRIDGE AND RETURN ALONG THE SAME ROUTE. L80-KHAYELITSHA - WILLOWVALE -------FROM TAXI RANK AT THE TREK GARAGE IN LANSDOWNE ROAD KHAYELITSHA, LEFT INTO

MEW WAY, LEFT ONTO R300, ONTO N1 ALONG N1 TO BEAUFORT WEST, INTO DONKIN STREET, RIGHT INTO VOORTREKKER STREET, INTO R61, ALONG R61 TO ABERDEEN, LEFT ONTO R57 TO GRAAFF REINET, THEN ALONG THE R61 TO QUEENSTOWN, COFIMVABA, TSOMO, NGQAMAKHWE, BUTTERWORTH, IDUTYWA STRAIGHT TO WILLOWVALE AND RETURN 537 KHAYELITSHA - EAST LONDON FROM THE TREK GARAGE IN LANSDOWNE ROAD KHAYELITSHA, LEFT INTO MEW WAY, LEFT ONTO N2, LEFT ONTO R300, ONTO N1, ALONG N1 UNTIL BEAUFORT WEST, RIGHT INTO R61, ALONG R61 TOWARDS GRAAFF REINETTE, TURN RIGHT TO PORT ELIZABETH, THROUGH JANSENVILLE, SOMERSET EAST, ADELAIDE, FORT BEAUFORT, MADALA, ALICE, KING WILLIAMS TOWN TO EAST LONDON AND RETURN ALONG THE SAME ROUTE. C38-KHAYELITSHA - QUEENSTOWN _____ FROM THE TAXI RANK AT THE TREK GARAGE IN LANSDOWNE ROAD KHAYELITSHA, LEFT INTO MEW WAY, LEFT ONTO R300, ONTO N1, ALONG N1 TO BEAUFORT WEST, INTO DONKIN STREET, RIGHT INTO VOORTREKKER STREET, INTO R61, ALONG R61 TO ABERDEEN, LEFT ONTO R57 TO GRAAFF REINET, THEN ALONG THE R61 TO QUEENSTOWN, RIGHT INTO ROBERTSON ROAD, RIGHT INTO CALDERWOOD STREET TO TAXI RANK IN CALDERWOOD STREET QUEENSTOWN AND RETURN ALONG THE SAME ROUTE. F55-KHAYELITSHA - KING WILLIAMSTOWN ------FROM TAXI RANK AT THE TREK GARAGE IN KHAYELITSHA, INTO LANSDOWNE ROAD, LEFT INTO MEW WAY, RIGHT ONTO N2, ALONG N2 TO KING WILLIAMSTOWN AND RETURN ALONG THE SAME ROUTE. L79-KHAYELITSHA - LADY FRERE _____ FROM TAXI RANK AT THE TREK GARAGE IN LANSDOWNE ROAD KHAYELITSHA, LEFT INTO MEW WAY, LEFT ONTO R300, ONTO N1 ALONG N1 TO BEAUFORT WEST INTO DONKIN STREET, RIGHT INTO VOORTREKKER STREET, INTO R61, ALONG R61 TO ABERDEEN, LEFT ONTO R57 TO GRAAF REINET, THEN ALONG THE R61 TO QUEENSTOWN, STRAIGHT TO LADY FRERE AND RETURN THE SAME ROUTE. E9-KHAYELITSHA - EAST LONDON _____ FROM TAXI RANK AT THE TREK GARAGE IN KHAYELITSHA, INTO LANSDOWNE ROAD, LEFT INTO MEW WAY, RIGHT ONTO N2, ALONG N2 TO KING WILLIAMSTOWN, ALONG N2 TO THE AMALINDA OFF-RAMP IN EAST LONDON, PROCEED ALONG THE OFF-RAMP TO THE STOP STREET, TURN RIGHT INTO VOORTREKKER ROAD AND PROCEED ALONG VOORTREKKER ROAD WHICH BECOMES AMALINDA MAIN ROAD TO THE FRERE HOSPITAL, TURN RIGHT INTO LENNOX ROAD AND PROCEED TO THE 4 WAY STOP AT THE ORIENTAL PLAZA, PROCEED ALONG MILNER ROAD TO THE STOP STREET, TURN RIGHT INTO ST. JOHN'S ROAD TO THE ROBOT, THEN TURN LEFT INTO NORT WEST EXPRESS WAY, PROCEED ALONG NORTH WEST EXPRESS WAY WHICH BECOMES BUFFALO STREET, TURN INTO EAST LONDON TAXI CITY RANK AND RETURN. KHAYELITSHA - JOHNANNESBURG

FROM KHAYELITSHA INTO MEW WAY, RIGHT INTO N2 LEFT TO R300 ONTO N1 ALONG Ν1 TO LAINGSBURG, BEAUFORT WEST STRAIGHT INTO N1, THREE SISTER, TURN LEFT N12 VICTORIA WEST BRITSTOWN, HOPE TOWN, BLOEMHOF, KIMBERLEY, WARRENTON, HOPSTAD, VENTERSDORP, POTCHEFSTROOM, JOHANNESBURG AND RETURN. OP.8246315. (2) MKOKO ANDILE STANFORD AS ID NO 5908085804085. (3) DISTRICT: WYNBERG. POSTAL ADDRESS: 7 HEATHER STREET, MANDALAY, 7785 C/O CODETA - KHAYELITSHA CODETA KUWAIT RANK; SOLOMON, TSHUKU AVE; TRUST FUND OFFICE, SITE C; KHAYELITSHA, 7784. (4) ADDITIONAL AUTHORITY, PERMIT NO. 603690/13 FROM MKOKO ANDILE STANFORD AS (14 X PASSENGERS, DISTRICT: WYNBERG). (5) 1 X 14 PASSENGERS. (6) THE CONVEYANCE OF TAXI PASSENGERS. (7) AUTHORITY: Permit No. 603690/13 473 KHAYELITSHA - SEA POINT ***** FROM TAXI RANK AT SITE C KHAYELITSHA, LEFT INTO LANSDOWNE ROAD TOWARDS MEW WAY, LEFT AT TRAFFIC SIGNAL AT MEW WAY, LEFT ONTO N2, PROCEED ALONG N2 WHICH BECOMES SETTLERS WAY, ALONG SETTLERS WAY, EASTERN BOULEVARD, INTO TABLE BAY BOULEVARD, RIGHT INTO WESTERN BOULEVARD, ALONG WESTERN BOULEVARD, LEFT INTO ASHSTEAD ROAD, RIGHT INTO MAIN ROAD TO REGENT STREET, RIGHT INTO QUEENS ROAD SEA POINT AND RETURN AS FOLLOWS: INTO REGENT STREET, INTO MAIN ROAD, ALONG MAIN ROAD WHICH BECOMES SOMERSET ROAD, LEFT INTO BUITENGRACHT STREET, RIGHT INTO HANS STRIJDOM AVE, LEFT INTO HEERENGRACHT, RIGHT INTO HERTZOG BOULEVARD, RIGHT INTO OSWALD PIROW STREET, RIGHT INTO TOP DECK CAPE TOWN RAILWAY STATION, LEFT INTO OSWALD PIROW STREET, RIGHT INTO EASTERN BOULEVARD, SETTLERS WAY, N2, MEW WAY, LANSDOWNE ROAD TO SITE C KHAYELITSHA, SUBJECT TO THE FOLLOWING CONDITIONS: 1) THAT PASSENGERS ARE NOT PICKED UP IN SEA POINT, 2) SUBJECT TO THE CONDITION THAT PASSENGERS ARE ONLY PICKED UP AT TOP DECK CAPE TOWN RAILWAY STATION ON THE RETURN JOURNEY AND 3) SUBJECT TO THE CONDITION THAT NO PASSENGERS ARE SET DOWN OR PICKED-UP ON WESTERN BOULEVARD. 607 - KHAYELITSHA - CAPE TOWN *********************** FROM TAXI RANK AT SITE C KHAYELITHSA, RIGHT INTO HOZA STREET, LEFT INTO LANSDOWNE ROAD TOWARDS MEW WAY, LEFT AT TRAFFIC SIGNAL AT MEW WAY, LEFT ONTO N2, PROCEED ALONG N2 WHICH BECOMES SETTLERS WAY, ALONG SETTLERS WAY, INTO EASTERN BOULEVARD, LEFT INTO OSWALD PIROW STREET, RIGHT INTO TOP DECK CAPE TOWN RAILWAY STATION CAPE TOWN AND RETURN ALONG THE SAME ROUTE SUBJECT TO THE CONDITION THAT ON THE FORWARD JOURNEY NO PASSENGERS ARE PICKED-UP OR SET DOWN AFTER THE VEHICLE HAS LEFT KHAYELITSHA AND ONLY DROPPED-OFF AT TOP DECK CAPE TOWN RAILWAY STATION AND ON THE RETURN JOURNEY NO PASSENGERS BE PICKED-UP AFTER LEAVING TOP DECK CAPE TOWN RAILWAY STATION AND ONLY DROPPED-OFF AFTER REACHING KHAYELITSHA. D27 - KHAYELITSHA - SEA POINT ***** FROM TAXI RANK AT SITE C KHAYELITSHA, LEFT INTO LANSDOWNE ROAD, LEFT INTO MEW WAY, LEFT ONTO N2, PROCEED ALONG N2 WHICH BECOMES SETTLERS WAY, ALONG SETTLERS WAY, INTO EASTERN BOULEVARD, INTO TABLE BAY BOULEVARD, INTO BUITENGRACHT

STREET, RIGHT INTO SOMERSET ROAD, ALONG MAIN ROAD, INTO REGENT STREET SEA POINT AND RETURN AS FOLLOWS: INTO REGENT STREET, INTO MAIN ROAD, INTO SOMERSET ROAD, LEFT INTO BUITENGRACHT STREET, RIGHT INTO HANS STRIJDOM AVE, LEFT INTO HEERENGRACHT ROAD, RIGHT INTO HERTZOG BOULEVARD, RIGHT INTO OSWALD PIROW STREET, RIGHT INTO TOP DECK CAPE TOWN RAILWAY STATION, CAPE TOWN, LEFT INTO OSWALD PIROW STREET, RIGHT INTO EASTERN BOULEVARD, INTO SETTLERS WAY, INTO MEW WAY, INTO LANSDOWNE ROAD TO TAXI RANK AT SITE C KHAYELITSHA SUBJECT TO THE FOLLOWING CONDITIONS: (1) THAT PASSENGERS ARE NOT PICKED UP IN SEA POINT; (2) SUBJECT TO THE CONDITION THAT PASSENGERS ARE ONLY PICKED UP AT TOP DECK CAPE TOWN RAILWAY STATION ON THE RETURN JOURNEY AND (3) SUBJECT TO THE CONDITION THAT NO PASSENGERS ARE SET DOWN OR PICKED-UP ON WESTERN BOULEVARD. E79 KUWAIT -HARARE _____ FROM TAXI RANK IN SITE C KUWAIT, LEFT INTO SOLOMON TSHUKU STREET, LEFT INTO MAPHONGWANA AVE, RIGHT INTO LANSDOWNE ROAD, INTO LUZUKO AND DRIFTSAND, INTO OLD FAURE ROAD, BACK INTO LANSDOWNE ROAD, RIGHT INTO MEW WAY, LEFT INTO PAMA ROAD, RIGHT INTO KUSANA ROAD, RIGHT INTO MAKABENI ROAD, LEFT INTO SPINE ROAD, LEFT INTO NTLAZANE ROAD, RIGHT INTO STEVE BIKO ROAD, LEFT INTO BUKWAYO ROAD, RIGHT INTO NCUMO ROAD, RIGHT INTO FUNZA STREET, INTO KUYASA. INTO WALTER SISULU ROAD, INTO MAKAYA OSCAR MPETHA, INTO TAMBO ROAD, INTO BATANDWA NDONDO ROAD TO HARARE AND RETURN ALONG THE SAME ROUTE E80 KUWAIT -MAKAZA _____ _____ FROM TAXI RANK IN SITE C KUWAIT, LEFT INTO SOLOMON TSHUKU STREET, LEFT INTO MAPHONGWANA AVE, RIGHT INTO LANSDOWNE ROAD, INTO LUZUKO AND DRIFTSAND, INTO OLD FAURE ROAD, BACK INTO LANSDOWNE ROAD, RIGHT INTO MEW WAY, LEFT INTO PAMA ROAD, RIGHT INTO KUSANA ROAD, RIGHT INTO MAKABENI ROAD, LEFT INTO SPINE ROAD, INTO LWANDLE DRIVE, INTO ALBERTINA SISULU, INTO MONGEZI ROAD, INTO LAWULO, RIGHT INTO LANSDOWNE ROAD, INTO TUTUAVE, RIGHT INTO LINDELA ROAD TO MAKAZA AND RETURN ALONG THE SAME ROUTE. E81 KUWAIT -MACASSAR _____ FROM TAXI RANK IN SITE C KUWAIT, RIGHT INTO SOLOMON TSHUKU STREET, LEFT INTO LANSDOWNE ROAD, RIGHT INTO MEW WAY, LEFT INTO PAMA ROAD, LEFT INTO BONGA DRIVE (M45), INTO SULANI DRIVE, INTO NYATHI AVE, INTO LANSDOWNE ROAD, RIGHT INTO FUKUTHA ROAD, INTO CEKECHA ROAD TO MACASSAR AND RETURN ALONG THE SAME ROUTE. ADDITIONAL AUTHORITY _____ KHAYELITSHA LONG DISTANCE ROUTES L80 KHAYELITSHA - WILLOWVALE _____ FROM TAXI RANK AT THE TREK GARAGE IN LANSDOWNE ROAD KHAYELITSHA, LEFT TNTO MEW WAY, LEFT ONTO R300, ONTO N1 ALONG N1 TO BEAUFORT WEST, INTO DONKIN

STREET, RIGHT INTO VOORTREKKER STREET, INTO R61, ALONG R61 TO ABERDEEN, LEFT ONTO R57 TO GRAAFF REINET, THEN ALONG THE R61 TO QUEENSTOWN, COFIMVABA, TSOMO, NGQAMAKHWE, BUTTERWORTH, IDUTYWA STRAIGHT TO WILLOWVALE AND RETURN. 537 KHAYELITSHA - EAST LONDON _____ FROM THE TREK GARAGE IN LANSDOWNE ROAD KHAYELITSHA, LEFT INTO MEW WAY, LEFT ONTO N2, LEFT ONTO R300, ONTO N1, ALONG N1 UNTIL BEAUFORT WEST, RIGHT INTO R61, ALONG R61 TOWARDS GRAAFF REINETTE, TURN RIGHT TO PORT ELIZABETH, THROUGH JANSENVILLE, SOMERSET EAST, ADELAIDE, FORT BEAUFORT, MADALA, ALICE. KING WILLIAMS TOWN TO EAST LONDON AND RETURN ALONG THE SAME ROUTE. C38 KHAYELITSHA - QUEENSTOWN _____ FROM THE TAXI RANK AT THE TREK GARAGE IN LANSDOWNE ROAD KHAYELITSHA, LEFT INTO MEW WAY, LEFT ONTO R300, ONTO N1, ALONG N1 TO BEAUFORT WEST, INTO DONKIN STREET, RIGHT INTO VOORTREKKER STREET, INTO R61, ALONG R61 TO ABERDEEN, LEFT ONTO R57 TO GRAAFF REINET, THEN ALONG THE R61 TO QUEENSTOWN, RIGHT INTO ROBERTSON ROAD, RIGHT INTO CALDERWOOD STREET TO TAXI RANK IN CALDERWOOD STREET QUEENSTOWN AND RETURN ALONG THE SAME ROUTE. F55 KHAYELITSHA - KING WILLIAMSTOWN _____ FROM TAXI RANK AT THE TREK GARAGE IN KHAYELITSHA, INTO LANSDOWNE ROAD, LEFT INTO MEW WAY, RIGHT ONTO N2, ALONG N2 TO KING WILLIAMSTOWN AND RETURN ALONG THE SAME ROUTE. L79 KHAYELITSHA - LADY FRERE _____ FROM TAXI RANK AT THE TREK GARAGE IN LANSDOWNE ROAD KHAYELITSHA, LEFT TNTO MEW WAY, LEFT ONTO R300, ONTO N1 ALONG N1 TO BEAUFORT WEST INTO DONKIN STREET, RIGHT INTO VOORTREKKER STREET, INTO R61, ALONG R61 TO ABERDEEN, LEFT ONTO R57 TO GRAAF REINET, THEN ALONG THE R61 TO QUEENSTOWN, STRAIGHT TO LADY FRERE AND RETURN THE SAME ROUTE. E9 KHAYELITSHA - EAST LONDON _____ FROM TAXI RANK AT THE TREK GARAGE IN KHAYELITSHA, INTO LANSDOWNE ROAD, LEFT INTO MEW WAY, RIGHT ONTO N2, ALONG N2 TO KING WILLIAMSTOWN, ALONG N2 TO THE AMALINDA OFF-RAMP IN EAST LONDON, PROCEED ALONG THE OFF-RAMP TO THE STOP STREET, TURN RIGHT INTO VOORTREKKER ROAD AND PROCEED ALONG VOORTREKKER ROAD WHICH BECOMES AMALINDA MAIN ROAD TO THE FRERE HOSPITAL, TURN RIGHT INTO LENNOX ROAD AND PROCEED TO THE 4 WAY STOP AT THE ORIENTAL PLAZA, PROCEED ALONG MILNER ROAD TO THE STOP STREET, TURN RIGHT INTO ST. JOHN'S ROAD TO THE ROBOT, THEN TURN LEFT INTO NORT WEST EXPRESS WAY, PROCEED ALONG NORTH WEST EXPRESS WAY WHICH BECOMES BUFFALO STREET, TURN INTO EAST LONDON TAXI CITY RANK AND RETURN. E98 KHAYELITSHA - UMTATA _____

FROM THE TAXI RANK AT THE TREK GARAGE IN LANSDOWNE ROAD KHAYELITSHA, LEFT INTO MEW WAY, LEFT ONTO R300, ONTO N1, ALONG N1 TO BEAUFORT WEST, INTO

DONKIN STREET, RIGHT INTO VOORTREKKER STREET, INTO R61, ALONG R61 TO ABERDEEN, LEFT ONTO R57 TO GRAAFF REINET, THEN ALONG THE R61 TO QUEENSTOWN, RIGHT INTO ROBERTSON ROAD, RIGHT INTO CALDERWOOD STREET TO TAXI RANK IN CALDERWOOD STREET QUEENSTOWN, INTO R61 TO TAXI RANK IN UMTATA AND RETURN ALONG THE SAME ROUTE. 060 KHAYELITSHA - MDANTSANE ------FROM KHAYELITSHA LEFT INTO MEW WAY, LEFT ONTO R300, RIGHT ONTO N1 ALONG Ν1 TO BEAUFORT WEST RIGHT ONTO R61 TO ABERDEEN, RIGHT ONTO R63 TO KEISKAMMAHOEK, PROCEED ALONG R352 TO TANDALA, LEFT ONTO N2 TO KING WILLIAMS TOWN, RIGHT INTO WELLINGTON STREET TO TAXI RANK IN KING WILLIAMS TOWN, MDANTSANE AND RETURN THE SAME ROUTE. 061 KHAYELITSHA - MDANTSANE _____ FROM KHAYELITSHA LEFT INTO MEW WAY, RIGHT ONTO N2, PAST SOMERSET WEST, GRABOUW, CALEDON, SWELLENDAM, RIVERSDALE, GEORGE, KNYSNA, HUMANSDORP, PORT ELIZABETH, GRAHAMSTOWN TO FISH RIVER NEAR PEDDIE AND RAY TO KING WILLIAMS TOWN MDANTSANE AND RETURN THE SAME ROUTE. E97 KHAYELITSHA - MDANTSANE _____ FROM TAXI RANK AT THE TREK GARAGE IN KHAYELITSHA, INTO LANSDOWNE ROAD, LEFT INTO MEW WAY, RIGHT ONTO N2, ALONG N2 TO PORT ELIZABETH, INTO R72, ALONG R72 TO TAXI RANK IN MDANTSANE AND RETURN ALONG THE SAME ROUTE SUBJECT TO THE CONDITION THAT ON THE FORWARD JOURNEY NO PASSENGERS ARE PICKED -UP AFTER LEAVING KHAYELITSHA AND ON THE RETURN JOURNEY NO PASSENGERS ARE DROPPED-OFF BEFORE REACHING KHAYELITSHA. M51 KHAYELITSHA - MATATIELE _____ FROM TAXI RANK AT THE TREK GARAGE IN LANSDOWNE ROAD KHAYELITSHA, LEFT TNTO MEW-WAY, LEFT ONTO R300, ONTO N1 ALONG N1 TO BEAUFORT WEST, INTO DONKIN STREET, RIGHT INTO VOORTREKKER STREET, INTO R61 TO ABERDEEN, LEFT ONTO R57 TO GRAAF REINET, LEFT ONTO N10 TO MIDDELBURG, LEFT ONTO R58 TO STEYNSBURG, MOLTENO, DORDRECHT, ELLIOT, INDWE, MACLAER, MOUNT FLETCHER STRAIGHT TO MATATIELE AND RETURN THE SAME ROUTE. E20 KHAYELITSHA - TSOLO _____ FROM TAXI RANK AT THE TREK GARAGE KHAYELITSHA, INTO LANSDOWNE ROAD, LEFT INTO MEW WAY, LEFT ONTO N2, ALONG N2, LEFT ONTO R300 TOWARDS N1, ONTO N1, ALONG N1 TO RICHMOND, RIGHT ONTO R398, ALONG R398 TO MIDDELBURG, ONTO R56, ALONG R56 TO INDWE, RIGHT ONTO R396, ALONG R396 TO TAXI RANK AT TSOLO AND RETURN ALONG THE SAME ROUTE. F61 KHAYELITSHA - TELLE BRIDGE FROM TAXI RANK AT TREK GARAGE IN LANSDOWNE ROAD KHAYELITSHA, LEFT INTO MEW WAY, LEFT ONTO N2, ALONG N2 TO R300, ONTO R300 TO N1, ONTO N1 TO COLESBERG, RIGHT ONTO R58 TO LADY GREY, RIGHT ONTO R393 TO STERKSPRUIT ONTO PALMIET AT

TELLE BRIDGE AND RETURN ALONG THE SAME ROUTE. KHAYELITSHA - EAST LONDON _____ FROM KHAYELITSHA, LEFT ONTO R300, ONTO N1, ALONG N1, TO BEAUFORT WEST, RIGHT INTO R61 TOWARDS GRAAF REINET, PEASTON, THROUGH JANSENVILLE, SOMERSET, BISHO, MDANTSANE, EAST LONDON AND RETURN THE SAME ROUTE. KHAYELITSHA - JOHNANNESBURG _____ FROM KHAYELITSHA INTO MEW WAY, RIGHT INTO N2 LEFT TO R300 ONTO N1 ALONG Ν1 TO LAINGSBURG, BEAUFORT WEST STRAIGHT INTO N1, THREE SISTER, TURN LEFT N12 VICTORIA WEST BRITSTOWN, HOPE TOWN, BLOEMHOF, KIMBERLEY, WARRENTON, HOPSTAD, VENTERSDORP, POTCHEFSTROOM, JOHANNESBURG AND RETURN. OP.8246316. (2) MANKAYI BANGANI B ID NO 5305205270083. (3) DISTRICT: WYNBERG. POSTAL ADDRESS: G114 STOFILE STREET, KHAYELITSHA, 7785 C/O CODETA - KHAYELITSHA CODETA KUWAIT RANK; SOLOMON, TSHUKU AVE; TRUST FUND OFFICE, SITE C; KHAYELITSHA, 7784. (4) ADDITIONAL AUTHORITY, PERMIT NO. 1790115/0 FROM MANKAYI BANGANI B (13 X PASSENGERS, DISTRICT: WYNBERG). (5) 1 X 13 PASSENGERS. (6) THE CONVEYANCE OF TAXI PASSENGERS. (7) AUTHORITY: Permit No. 1790115/0 473 KHAYELITSHA - SEA POINT ------FROM TAXI RANK AT SITE C KHAYELITSHA, LEFT INTO LANSDOWNE ROAD TOWARDS MEW WAY, LEFT AT TRAFFIC SIGNAL AT MEW WAY, LEFT ONTO N2, PROCEED ALONG N2 WHICH BECOMES SETTLERS WAY, ALONG SETTLERS WAY, EASTERN BOULEVARD, INTO TABLE BAY BOULEVARD, RIGHT INTO WESTERN BOULEVARD, ALONG WESTERN BOULEVARD, LEFT INTO ASHSTEAD ROAD, RIGHT INTO MAIN ROAD TO REGENT STREET, RIGHT INTO QUEENS ROAD SEA POINT AND RETURN AS FOLLOWS: INTO REGENT STREET, INTO MAIN ROAD, ALONG MAIN ROAD WHICH BECOMES SOMERSET ROAD, LEFT INTO BUITENGRACHT STREET, RIGHT INTO HANS STRIJDOM AVE, LEFT INTO HEERENGRACHT, RIGHT INTO HERTZOG BOULEVARD, RIGHT INTO OSWALD PIROW STREET, RIGHT INTO TOP DECK CAPE TOWN RAILWAY STATION, LEFT INTO OSWALD PIROW STREET, RIGHT INTO EASTERN BOULEVARD, SETTLERS WAY, N2, MEW WAY, LANSDOWNE ROAD TO SITE C KHAYELITSHA.SUBJECT TO THE FOLLOWING CONDITION: 1) THAT PASSENGERS ARE NOT PICKED UP IN SEA POINT, 2) SUBJECT TO THE CONDITION THAT PASSENGERS ARE ONLY PICKED UP AT TOP DECK CAPE TOWN RAILWAY STATION ON THE RETURN JOURNEY AND 3) SUBJECT TO THE CONDITION THAT NOPASSENGERSARESETDOWN OR PICKED-UP ON WESTERN BOULEVARD. 607 KHAYELITSHA - CAPE TOWN _____ FROM TAXI RANK AT SITE C, KHAYELITSHA, RIGHT INTO HOZA STREET, LEFT INTO LANSDOWNE ROAD TOWARDS MEW WAY, LEFT AT TRAFFIC SIGNAL AT MEW WAY, LEFT ONTO N2, PROCEED ALONG N2 WHICH BECOMES SETTLERS WAY, ALONG SETTLERS WAY, INTO EASTERN BOULEVARD, LEFT INTO OSWALD PIROW STREET, RIGHT INTO TOP DECK CAPE TOWN RAILWAY STATION CAPE TOWN AND RETURN ALONG THE

SAME ROUTE SUBJECT TO THE CONDITION THAT ON THE FORWARD JOURNEY NO

PASSENGERS ARE PICKED-UP OR SET DOWN AFTER THE VEHICLE HAS LEFT KHAYELTTSHA AND ONLY DROPPED-OFF AT TOP DECK CAPE TOWN RAILWAY STATION AND ON THE RETURN JOURNEY NO PASSENGERS BE PICKED-UP AFTER LEAVING TOP DECK CAPE TOWN RAILWAY STATION AND ONLY DROPPED-OFF. D27 KHAYELITSHA - SEA POINT _____ FROM TAXI RANK AT SITE C KHAYELITSHA, LEFT INTO LANSDOWNE ROAD, LEFT INTO MEW WAY, LEFT ONTO N2, PROCEED ALONG N2 WHICH BECOMES SETTLERS WAY, ALONG SETTLERS WAY, INTO EASTERN BOULEVARD, INTO TABLE BAY BOULEVARD, INTO BUITENGRACHT STREET, RIGHT INTO SOMERSET ROAD, ALONG MAIN ROAD, INTO REGENT STREET SEA POINT AND RETURN AS FOLLOWS: INTO REGENT STREET INTO MAIN ROAD, INTO SOMERSET ROAD, LEFT INTO BUITENGRACHT STREET, RIGHT INTO HANS STRIJDOM AVE, LEFT INTO HEERENGRACHT ROAD, RIGHT INTO HERTZOG BOULEVARD, RIGHT INTO OSWALD PIROW STREET, RIGHT INTO TOP DECK CAPE TOWN RAILWAY STATION CAPE TOWN, LEFT INTO OSWALD PIROW STREET, RIGHT INTO EASTERN BOULEVARD, INTO SETTLERS WAY, INTO MEW WAY, INTO LANSDOWNE ROAD ΤO TAXI RANK AT SITE C KHAYELITSHA SUBJECT TO THE FOLLOWING CONDITION: 1) THAT PASSENGERS ARE NOT PICKED UP IN SEA POINT, 2) SUBJECT TO THE CONDITION THAT PASSENGERS ARE ONLY PICKED UP AT TOP DECK CAPE TOWN RAILWAY STATION ON THE RETURN JOURNEY AND 3) SUBJECT TO THE CONDITION THAT NO PASSENGERS ARE SET DOWN OR PICKED-UP ON WESTERN BOULEVARD ABOVE ROUTES ARE SUBJECT TO THE FOLLOWING CONDITIONS: A. THAT NO PASSENGERS ARE PICKED UP AT ANY OTHER TAXI RANK. B. THE VEHICLE MUST BE REGISTERED IN THE NAME OF HE LICENCE HOLDER. C. THE HOLDER OF THIS LICENCE IS PROHIBITED FROM ENTERING INTO ANY AGREEMENT WHEREBY ANOTHER PARTY IS PERMITTED TO UNDERTAKE ROAD TRANSPORTATION FOR OWN GAIN UNDER AUTHORITY OF THIS LICENCE. D. THE COMPLETE ROUTE MUST BE TRAVERSED AND NOT ONLY A PORTION OF IT. E. THE AUTHORITY IS REVIEWABLE AT ANY TIME. OPERATOR TO ADHERE TO THE CODE OF CONDUCT PRESCRIBED BY Ε. THE PROVINCAL REGISTRAR FOR MINIBUS TAXI OPERATORS ADD WHEN LONG DISTANCE: ROUTES THROUGH ALL TOWNS AND CITIES ARE SUBJECT TO ANY APPLICABLE MUNICIPAL BY-LAWS AND OTHER CONDITIONS. THIS OPERATING LICENCE IS ONLY VALID WHILST THE PASSENGERS ARE PROTECTED ΒY A VALID PASSENGER LIABILITY INSURANCE COVER. ADDITIONAL AUTHORITY _____ E98-KHAYELITSHA - UMTATA _____ FROM THE TAXI RANK AT THE TREK GARAGE IN LANSDOWNE ROAD KHAYELITSHA, LEFT INTO MEW WAY, LEFT ONTO R300, ONTO N1, ALONG N1 TO BEAUFORT WEST, INTO DONKIN STREET, RIGHT INTO VOORTREKKER STREET, INTO R61, ALONG R61 TO ABERDEEN, LEFT ONTO R57 TO GRAAFF REINET, THEN ALONG THE R61 TO QUEENSTOWN,

RIGHT INTO ROBERTSON ROAD, RIGHT INTO CALDERWOOD STREET TO TAXI RANK IN

CALDERWOOD STREET QUEENSTOWN, INTO R61 TO TAXI RANK IN UMTATA AND RETURN ALONG THE SAME ROUTE. 060-KHAYELITSHA - MDANTSANE FROM KHAYELITSHA LEFT INTO MEW WAY, LEFT ONTO R300, RIGHT ONTO N1 ALONG Ν1 TO BEAUFORT WEST RIGHT ONTO R61 TO ABERDEEN, RIGHT ONTO R63 TO KEISKAMMAHOEK, PROCEED ALONG R352 TO TANDALA, LEFT ONTO N2 TO KING WILLIAMS TOWN, RIGHT INTO WELLINGTON STREET TO TAXI RANK IN KING WILLIAMS TOWN, MDANTSANE AND RETURN THE SAME ROUTE. 061-KHAYELITSHA - MDANTSANE _____ FROM KHAYELITSHA LEFT INTO MEW WAY, RIGHT ONTO N2, PAST SOMERSET WEST, GRABOUW, CALEDON, SWELLENDAM, RIVERSDALE, GEORGE, KNYSNA, HUMANSDORP, PORT ELIZABETH, GRAHAMSTOWN TO FISH RIVER NEAR PEDDIE AND RAY TO KING WILLIAMS TOWN MDANTSANE AND RETURN THE SAME ROUTE. E97-KHAYELITSHA - MDANTSANE _____ FROM TAXI RANK AT THE TREK GARAGE IN KHAYELITSHA, INTO LANSDOWNE ROAD, LEFT INTO MEW WAY, RIGHT ONTO N2, ALONG N2 TO PORT ELIZABETH, INTO R72, ALONG R72 TO TAXI RANK IN MDANTSANE AND RETURN ALONG THE SAME ROUTE SUBJECT TO THE CONDITION THAT ON THE FORWARD JOURNEY NO PASSENGERS ARE PICKED -UP AFTER LEAVING KHAYELITSHA AND ON THE RETURN JOURNEY NO PASSENGERS ARE DROPPED-OFF BEFORE REACHING KHAYELITSHA. M51-KHAYELITSHA - MATATIELE _____ FROM TAXI RANK AT THE TREK GARAGE IN LANSDOWNE ROAD KHAYELITSHA, LEFT INTO MEW-WAY, LEFT ONTO R300, ONTO N1 ALONG N1 TO BEAUFORT WEST, INTO DONKIN STREET, RIGHT INTO VOORTREKKER STREET, INTO R61 TO ABERDEEN, LEFT ONTO R57 TO GRAAF REINET, LEFT ONTO N10 TO MIDDELBURG, LEFT ONTO R58 TO STEYNSBURG, MOLTENO, DORDRECHT, ELLIOT, INDWE, MACLAER, MOUNT FLETCHER STRAIGHT TO MATATIELE AND RETURN THE SAME ROUTE. E20-KHAYELITSHA - TSOLO _____ FROM TAXI RANK AT THE TREK GARAGE KHAYELITSHA, INTO LANSDOWNE ROAD, LEFT INTO MEW WAY, LEFT ONTO N2, ALONG N2, LEFT ONTO R300 TOWARDS N1, ONTO N1, ALONG N1 TO RICHMOND, RIGHT ONTO R398, ALONG R398 TO MIDDELBURG, ONTO R56, ALONG R56 TO INDWE, RIGHT ONTO R396, ALONG R396 TO TAXI RANK AT TSOLO AND RETURN ALONG THE SAME ROUTE. F61-KHAYELITSHA - TELLE BRIDGE -----FROM TAXI RANK AT TREK GARAGE IN LANSDOWNE ROAD KHAYELITSHA, LEFT INTO MEW WAY, LEFT ONTO N2, ALONG N2 TO R300, ONTO R300 TO N1, ONTO N1 TO COLESBERG, RIGHT ONTO R58 TO LADY GREY, RIGHT ONTO R393 TO STERKSPRUIT ONTO PALMIET AT TELLE BRIDGE AND RETURN ALONG THE SAME ROUTE. L80-KHAYELITSHA - WILLOWVALE _____

FROM TAXI RANK AT THE TREK GARAGE IN LANSDOWNE ROAD KHAYELITSHA, LEFT TNTO MEW WAY, LEFT ONTO R300, ONTO N1 ALONG N1 TO BEAUFORT WEST, INTO DONKIN STREET, RIGHT INTO VOORTREKKER STREET, INTO R61, ALONG R61 TO ABERDEEN, LEFT ONTO R57 TO GRAAFF REINET, THEN ALONG THE R61 TO QUEENSTOWN, COFIMVABA, TSOMO, NGQAMAKHWE, BUTTERWORTH, IDUTYWA STRAIGHT TO WILLOWVALE AND RETURN. 537 KHAYELITSHA - EAST LONDON _____ FROM THE TREK GARAGE IN LANSDOWNE ROAD KHAYELITSHA, LEFT INTO MEW WAY, LEFT ONTO N2, LEFT ONTO R300, ONTO N1, ALONG N1 UNTIL BEAUFORT WEST, RIGHT TNTO R61, ALONG R61 TOWARDS GRAAFF REINETTE, TURN RIGHT TO PORT ELIZABETH, THROUGH JANSENVILLE, SOMERSET EAST, ADELAIDE, FORT BEAUFORT, MADALA, ALTCE. KING WILLIAMS TOWN TO EAST LONDON AND RETURN ALONG THE SAME ROUTE. C38-KHAYELITSHA - QUEENSTOWN _____ FROM THE TAXI RANK AT THE TREK GARAGE IN LANSDOWNE ROAD KHAYELITSHA, LEFT INTO MEW WAY, LEFT ONTO R300, ONTO N1, ALONG N1 TO BEAUFORT WEST, INTO DONKIN STREET, RIGHT INTO VOORTREKKER STREET, INTO R61, ALONG R61 TO ABERDEEN, LEFT ONTO R57 TO GRAAFF REINET, THEN ALONG THE R61 TO QUEENSTOWN, RIGHT INTO ROBERTSON ROAD, RIGHT INTO CALDERWOOD STREET TO TAXI RANK IN CALDERWOOD STREET QUEENSTOWN AND RETURN ALONG THE SAME ROUTE. F55-KHAYELITSHA - KING WILLIAMSTOWN FROM TAXI RANK AT THE TREK GARAGE IN KHAYELITSHA, INTO LANSDOWNE ROAD, LEFT INTO MEW WAY, RIGHT ONTO N2, ALONG N2 TO KING WILLIAMSTOWN AND RETURN ALONG THE SAME ROUTE. L79-KHAYELITSHA - LADY FRERE FROM TAXI RANK AT THE TREK GARAGE IN LANSDOWNE ROAD KHAYELITSHA, LEFT TNTO MEW WAY, LEFT ONTO R300, ONTO N1 ALONG N1 TO BEAUFORT WEST INTO DONKIN STREET, RIGHT INTO VOORTREKKER STREET, INTO R61, ALONG R61 TO ABERDEEN, LEFT ONTO R57 TO GRAAF REINET, THEN ALONG THE R61 TO QUEENSTOWN, STRAIGHT TO LADY FRERE AND RETURN THE SAME ROUTE. E9-KHAYELITSHA - EAST LONDON _____ FROM TAXI RANK AT THE TREK GARAGE IN KHAYELITSHA, INTO LANSDOWNE ROAD, LEFT INTO MEW WAY, RIGHT ONTO N2, ALONG N2 TO KING WILLIAMSTOWN, ALONG N2 TO THE AMALINDA OFF-RAMP IN EAST LONDON, PROCEED ALONG THE OFF-RAMP TO THE STOP STREET, TURN RIGHT INTO VOORTREKKER ROAD AND PROCEED ALONG VOORTREKKER ROAD WHICH BECOMES AMALINDA MAIN ROAD TO THE FRERE HOSPITAL, TURN RIGHT INTO LENNOX ROAD AND PROCEED TO THE 4 WAY STOP AT THE ORIENTAL PLAZA, PROCEED ALONG MILNER ROAD TO THE STOP STREET, TURN RIGHT INTO ST. JOHN'S ROAD TO THE ROBOT, THEN TURN LEFT INTO NORT WEST EXPRESS WAY, PROCEED ALONG NORTH WEST EXPRESS WAY WHICH BECOMES BUFFALO STREET, TURN INTO EAST LONDON TAXI CITY RANK AND RETURN. KHAYELITSHA - JOHNANNESBURG

FROM KHAYELITSHA INTO MEW WAY, RIGHT INTO N2 LEFT TO R300 ONTO N1 ALONG N1 TO LAINGSBURG, BEAUFORT WEST STRAIGHT INTO N1, THREE SISTER, TURN LEFT N12 VICTORIA WEST BRITSTOWN, HOPE TOWN, BLOEMHOF, KIMBERLEY, WARRENTON, HOPSTAD, VENTERSDORP, POTCHEFSTROOM, JOHANNESBURG AND RETURN. OP.8246320. (2) MGUMANE PATRICK MONELISI PM ID NO 6211265665080. (3) DISTRICT: WYNBERG. POSTAL ADDRESS: 40174 MAKAZA, KHAYLITSHA, 7784 C/O CODETA - KHAYELITSHA CODETA KUWAIT RANK; SOLOMON, TSHUKU AVE; TRUST FUND OFFICE, SITE C; KHAYELITSHA, 7784. (4) ADDITIONAL AUTHORITY, PERMIT NO. 1737289/2 FROM MGUMANE PATRICK MONELISI PM (15 X PASSENGERS, DISTRICT: WYNBERG). (5) 1 X 15 PASSENGERS. (6) THE CONVEYANCE OF OTHER. (7) AUTHORITY: Permit No. 1737289/2 473 KHAYELITSHA -SEA POINT _____ FROM TAXI RANK AT SITE C KHAYELITSHA, LEFT INTO LANSDOWNE ROAD TOWARDS MEW WAY, LEFT AT TRAFFIC SIGNAL AT MEW WAY, LEFT ONTO N2, PROCEED ALONG N2 WHICH BECOMES SETTLERS WAY, ALONG SETTLERS WAY, EASTERN BOULEVARD, INTO TABLE BAY BOULEVARD, RIGHT INTO WESTERN BOULEVARD, ALONG WESTERN BOULEVARD, LEFT INTO ASHSTEAD ROAD, RIGHT INTO MAIN ROAD TO REGENT STREET, RIGHT INTO QUEENS ROAD SEA POINT AND RETURN AS FOLLOWS: INTO REGENT STREET, INTO MAIN ROAD, ALONG MAIN ROAD WHICH BECOMES SOMERSET ROAD, LEFT INTO BUITENGRACHT STREET, RIGHT INTO HANS STRIJDOM AVE, LEFT INTO HEERENGRACHT, RIGHT INTO HERTZOG BOULEVARD, RIGHT INTO OSWALD PIROW STREET, RIGHT INTO TOP DECK CAPE TOWN RAILWAY STATION, LEFT INTO OSWALD PIROW STREET, RIGHT INTO EASTERN BOULEVARD, SETTLERS WAY, N2, MEW WAY, LANSDOWNE ROAD TO SITE C KHAYELITSHA.SUBJECT TO THE FOLLOWING CONDITION: 1) THAT PASSENGERS ARE NOT PICKED UP IN SEA POINT, 2) SUBJECT TO THE CONDITION THAT PASSENGERS ARE ONLY PICKED UP AT TOP DECK CAPE TOWN RAILWAY STATION ON THE RETURN JOURNEY AND 3) SUBJECT TO THE CONDITION THAT NO PASSENGERS ARE SET DOWN OR PICKED-UP ON WESTERN BOULEVARD. 607 KHAYELITSHA -CAPE TOWN _____ FROM TAXI RANK AT SITE C, KHAYELITSHA, RIGHT INTO HOZA STREET, LEFT INTO LANSDOWNE ROAD TOWARDS MEW WAY, LEFT AT TRAFFIC SIGNAL AT MEW WAY, LEFT ONTO N2, PROCEED ALONG N2 WHICH BECOMES SETTLERS WAY, ALONG SETTLERS WAY, INTO EASTERN BOULEVARD, LEFT INTO OSWALD PIROW STREET, RIGHT INTO TOP DECK CAPE TOWN RAILWAY STATION CAPE TOWN AND RETURN ALONG THE SAME ROUTE SUBJECT TO THE CONDITION THAT ON THE FORWARD JOURNEY NO PASSENGERS ARE PICKED-UP OR SET DOWN AFTER THE VEHICLE HAS LEFT KHAYELITSHA AND ONLY DROPPED-OFF AT TOP DECK CAPE TOWN RAILWAY STATION AND ON THE RETURN JOURNEY NO PASSENGERS BE PICKED-UP AFTER LEAVING TOP DECK CAPE TOWN RAILWAY STATION AND ONLY DROPPED-OFF AFTER REACHING KHAYELITSHA. D27 KHAYELITSHA - SEA POINT

_____ FROM TAXI RANK AT SITE C KHAYELITSHA, LEFT INTO LANSDOWNE ROAD, LEFT INTO MEW WAY, LEFT ONTO N2, PROCEED ALONG N2 WHICH BECOMES SETTLERS WAY, ALONG SETTLERS WAY, INTO EASTERN BOULEVARD, INTO TABLE BAY BOULEVARD, INTO BUITENGRACHT STREET, RIGHT INTO SOMERSET ROAD, ALONG MAIN ROAD, INTO REGENT STREET SEA POINT AND RETURN AS FOLLOWS: INTO REGENT STREET, INTO MAIN ROAD, INTO SOMERSET ROAD, LEFT INTO BUITENGRACHT STREET, RIGHT INTO HANS STRIJDOM AVE, LEFT INTO HEERENGRACHT ROAD, RIGHT INTO HERTZOG BOULEVARD, RIGHT TNTO OSWALD PIROW STREET, RIGHT INTO TOP DECK CAPE TOWN RAILWAY STATION CAPE TOWN, LEFT INTO OSWALD PIROW STREET, RIGHT INTO EASTERN BOULEVARD, INTO SETTLERS WAY, INTO MEW WAY, INTO LANSDOWNE ROAD TO TAXI RANK AT SITE C KHAYELITSHA SUBJECT TO THE FOLLOWING CONDITION: 1) THAT PASSENGERS ARE NOT PICKED UP IN SEA POINT, 2) SUBJECT TO THE CONDITION THAT PASSENGERS ARE ONLY PICKED UP AT TOP DECK CAPE TOWN RAILWAY STATION ON THE RETURN JOURNEY AND 3) SUBJECT TO THE CONDITION THAT NO PASSENGERS ARE SET DOWN OR PICKED-UP ON WESTERN BOULEVARD. E79 KUWAIT - HARARE _____ FROM TAXI RANK IN SITE C KUWAIT, LEFT INTO SOLOMON TSHUKU STREET, LEFT TNTO MAPHONGWANA AVE, RIGHT INTO LANSDOWNE ROAD, INTO LUZUKO AND DRIFTSAND, INTO OLD FAURE ROAD, BACK INTO LANSDOWNE ROAD, RIGHT INTO MEW WAY, LEFT INTO PAMA ROAD, RIGHT INTO KUSANA ROAD, RIGHT INTO MAKABENI ROAD, LEFT INTO SPINE ROAD, LEFT INTO NTLAZANE ROAD, RIGHT INTO STEVE BIKO ROAD, LEFT INTO BUKWAYO ROAD, RIGHT INTO NCUMO ROAD, RIGHT INTO FUNZA STREET, INTO KUYASA. INTO WALTER SISULU ROAD, INTO MAKAYA OSCAR MPETHA, INTO TAMBO ROAD, INTO BATANDWA NDONDO ROAD TO HARARE AND RETURN ALONG THE SAME ROUTE. E80 KUWAIT - MAKAZA _____ FROM TAXI RANK IN SITE C KUWAIT, LEFT INTO SOLOMON TSHUKU STREET, LEFT TNTO MAPHONGWANA AVE, RIGHT INTO LANSDOWNE ROAD, INTO LUZUKO AND DRIFTSAND, INTO OLD FAURE ROAD, BACK INTO LANSDOWNE ROAD, RIGHT INTO MEW WAY, LEFT INTO PAMA ROAD, RIGHT INTO KUSANA ROAD, RIGHT INTO MAKABENI ROAD, LEFT INTO SPINE ROAD, INTO LWANDLE DRIVE, INTO ALBERTINA SISULU, INTO MONGEZI ROAD, INTO LAWULO, RIGHT INTO LANSDOWNE ROAD, INTO TUTUAVE, RIGHT INTO LINDELA ROAD TO MAKAZA AND RETURN ALONG THE SAME ROUTE. E81 KUWAIT - MACASSAR _____ FROM TAXI RANK IN SITE C KUWAIT, RIGHT INTO SOLOMON TSHUKU STREET, LEFT INTO LANSDOWNE ROAD, RIGHT INTO MEW WAY, LEFT INTO PAMA ROAD, LEFT INTO BONGA DRIVE (M45), INTO SULANI DRIVE, INTO NYATHI AVE, INTO LANSDOWNE ROAD, RIGHT INTO FUKUTHA ROAD, INTO CEKECHA ROAD TO MACASSAR AND RETURN ALONG THE SAME ROUTE. E98-KHAYELITSHA - UMTATA _____

FROM THE TAXI RANK AT THE TREK GARAGE IN LANSDOWNE ROAD KHAYELITSHA, LEFT INTO MEW WAY, LEFT ONTO R300, ONTO N1, ALONG N1 TO BEAUFORT WEST, INTO DONKIN STREET, RIGHT INTO VOORTREKKER STREET, INTO R61, ALONG R61 TO ABERDEEN, LEFT ONTO R57 TO GRAAFF REINET, THEN ALONG THE R61 TO QUEENSTOWN, RIGHT INTO ROBERTSON ROAD, RIGHT INTO CALDERWOOD STREET TO TAXI RANK IN CALDERWOOD STREET QUEENSTOWN, INTO R61 TO TAXI RANK IN UMTATA AND RETURN ALONG THE SAME ROUTE. 060-KHAYELITSHA - MDANTSANE _____ FROM KHAYELITSHA LEFT INTO MEW WAY, LEFT ONTO R300, RIGHT ONTO N1 ALONG Ν1 TO BEAUFORT WEST RIGHT ONTO R61 TO ABERDEEN, RIGHT ONTO R63 TO KEISKAMMAHOEK, PROCEED ALONG R352 TO TANDALA, LEFT ONTO N2 TO KING WILLIAMS TOWN, RIGHT INTO WELLINGTON STREET TO TAXI RANK IN KING WILLIAMS TOWN, MDANTSANE AND RETURN THE SAME ROUTE. 061-KHAYELITSHA - MDANTSANE _____ FROM KHAYELITSHA LEFT INTO MEW WAY, RIGHT ONTO N2, PAST SOMERSET WEST, GRABOUW, CALEDON, SWELLENDAM, RIVERSDALE, GEORGE, KNYSNA, HUMANSDORP, PORT ELIZABETH, GRAHAMSTOWN TO FISH RIVER NEAR PEDDIE AND RAY TO KING WILLIAMS TOWN MDANTSANE AND RETURN THE SAME ROUTE. E97-KHAYELITSHA - MDANTSANE FROM TAXI RANK AT THE TREK GARAGE IN KHAYELITSHA, INTO LANSDOWNE ROAD, LEFT INTO MEW WAY, RIGHT ONTO N2, ALONG N2 TO PORT ELIZABETH, INTO R72, ALONG R72 TO TAXI RANK IN MDANTSANE AND RETURN ALONG THE SAME ROUTE SUBJECT TO THE CONDITION THAT ON THE FORWARD JOURNEY NO PASSENGERS ARE PICKED -UP AFTER LEAVING KHAYELITSHA AND ON THE RETURN JOURNEY NO PASSENGERS ARE DROPPED-OFF BEFORE REACHING KHAYELITSHA. M51-KHAYELITSHA - MATATIELE ------FROM TAXI RANK AT THE TREK GARAGE IN LANSDOWNE ROAD KHAYELITSHA, LEFT INTO MEW-WAY, LEFT ONTO R300, ONTO N1 ALONG N1 TO BEAUFORT WEST, INTO DONKIN STREET, RIGHT INTO VOORTREKKER STREET, INTO R61 TO ABERDEEN, LEFT ONTO R57 TO GRAAF REINET, LEFT ONTO N10 TO MIDDELBURG, LEFT ONTO R58 TO STEYNSBURG, MOLTENO, DORDRECHT, ELLIOT, INDWE, MACLAER, MOUNT FLETCHER STRAIGHT TO MATATIELE AND RETURN THE SAME ROUTE. E20-KHAYELITSHA - TSOLO _____ FROM TAXI RANK AT THE TREK GARAGE KHAYELITSHA, INTO LANSDOWNE ROAD, LEFT INTO MEW WAY, LEFT ONTO N2, ALONG N2, LEFT ONTO R300 TOWARDS N1, ONTO N1, ALONG N1 TO RICHMOND, RIGHT ONTO R398, ALONG R398 TO MIDDELBURG, ONTO R56, ALONG R56 TO INDWE, RIGHT ONTO R396, ALONG R396 TO TAXI RANK AT TSOLO AND RETURN ALONG THE SAME ROUTE. F61-KHAYELITSHA - TELLE BRIDGE _____ FROM TAXI RANK AT TREK GARAGE IN LANSDOWNE ROAD KHAYELITSHA, LEFT INTO MEW WAY, LEFT ONTO N2, ALONG N2 TO R300, ONTO R300 TO N1, ONTO N1 TO COLESBERG,

RIGHT ONTO R58 TO LADY GREY, RIGHT ONTO R393 TO STERKSPRUIT ONTO PALMIET AТ TELLE BRIDGE AND RETURN ALONG THE SAME ROUTE. L80-KHAYELITSHA - WILLOWVALE _____ FROM TAXI RANK AT THE TREK GARAGE IN LANSDOWNE ROAD KHAYELITSHA, LEFT TNTO MEW WAY, LEFT ONTO R300, ONTO N1 ALONG N1 TO BEAUFORT WEST, INTO DONKIN STREET, RIGHT INTO VOORTREKKER STREET, INTO R61, ALONG R61 TO ABERDEEN, LEFT ONTO R57 TO GRAAFF REINET, THEN ALONG THE R61 TO QUEENSTOWN, COFIMVABA, TSOMO, NGQAMAKHWE, BUTTERWORTH, IDUTYWA STRAIGHT TO WILLOWVALE AND RETURN. 537 KHAYELITSHA - EAST LONDON ------FROM THE TREK GARAGE IN LANSDOWNE ROAD KHAYELITSHA, LEFT INTO MEW WAY, LEFT ONTO N2, LEFT ONTO R300, ONTO N1, ALONG N1 UNTIL BEAUFORT WEST, RIGHT INTO R61, ALONG R61 TOWARDS GRAAFF REINETTE, TURN RIGHT TO PORT ELIZABETH, THROUGH JANSENVILLE, SOMERSET EAST, ADELAIDE, FORT BEAUFORT, MADALA, ALICE, KING WILLIAMS TOWN TO EAST LONDON AND RETURN ALONG THE SAME ROUTE. C38-KHAYELITSHA - QUEENSTOWN ------FROM THE TAXI RANK AT THE TREK GARAGE IN LANSDOWNE ROAD KHAYELITSHA, LEFT INTO MEW WAY, LEFT ONTO R300, ONTO N1, ALONG N1 TO BEAUFORT WEST, INTO DONKIN STREET, RIGHT INTO VOORTREKKER STREET, INTO R61, ALONG R61 TO ABERDEEN, LEFT ONTO R57 TO GRAAFF REINET, THEN ALONG THE R61 TO QUEENSTOWN, RIGHT INTO ROBERTSON ROAD, RIGHT INTO CALDERWOOD STREET TO TAXI RANK IN CALDERWOOD STREET QUEENSTOWN AND RETURN ALONG THE SAME ROUTE. F55-KHAYELITSHA - KING WILLIAMSTOWN _____ FROM TAXI RANK AT THE TREK GARAGE IN KHAYELITSHA, INTO LANSDOWNE ROAD, LEFT INTO MEW WAY, RIGHT ONTO N2, ALONG N2 TO KING WILLIAMSTOWN AND RETURN ALONG THE SAME ROUTE. L79-KHAYELITSHA - LADY FRERE _____ FROM TAXI RANK AT THE TREK GARAGE IN LANSDOWNE ROAD KHAYELITSHA, LEFT INTO MEW WAY, LEFT ONTO R300, ONTO N1 ALONG N1 TO BEAUFORT WEST INTO DONKIN STREET, RIGHT INTO VOORTREKKER STREET, INTO R61, ALONG R61 TO ABERDEEN, LEFT ONTO R57 TO GRAAF REINET, THEN ALONG THE R61 TO QUEENSTOWN, STRAIGHT TO LADY FRERE AND RETURN THE SAME ROUTE. E9-KHAYELITSHA - EAST LONDON _____ FROM TAXI RANK AT THE TREK GARAGE IN KHAYELITSHA, INTO LANSDOWNE ROAD, LEFT INTO MEW WAY, RIGHT ONTO N2, ALONG N2 TO KING WILLIAMSTOWN, ALONG N2 TO THE AMALINDA OFF-RAMP IN EAST LONDON, PROCEED ALONG THE OFF-RAMP TO THE STOP STREET, TURN RIGHT INTO VOORTREKKER ROAD AND PROCEED ALONG VOORTREKKER ROAD WHICH BECOMES AMALINDA MAIN ROAD TO THE FRERE HOSPITAL, TURN RIGHT INTO LENNOX ROAD AND PROCEED TO THE 4 WAY STOP AT THE ORIENTAL PLAZA, PROCEED

WYNBERG. POSTAL ADDRESS: 40 AUBER AVENUE, MANDALAY, 7785 C/O CODETA -KHAYELITSHA CODETA KUWAIT RANK; SOLOMON, TSHUKU AVE; TRUST FUND OFFICE, SITE C; KHAYELITSHA, 7784. (4) ADDITIONAL AUTHORITY, PERMIT NO. 604016/5 FROM MDITSHWA ZONKINTSUKU Z (15 X PASSENGERS, DISTRICT: WYNBERG). (5) 1 X 15 PASSENGERS. (6) THE CONVEYANCE OF TAXI PASSENGERS. (7) AUTHORITY: Permit No. 604016/5 473 KHAYELITSHA - SEA POINT FROM TAXI RANK AT SITE C KHAYELITSHA, LEFT INTO LANSDOWNE ROAD TOWARDS MEW WAY, LEFT AT TRAFFIC SIGNAL AT MEW WAY, LEFT ONTO N2, PROCEED ALONG N2 WHICH BECOMES SETTLERS WAY, ALONG SETTLERS WAY, EASTERN BOULEVARD, INTO TABLE BAY BOULEVARD, RIGHT INTO WESTERN BOULEVARD, ALONG WESTERN BOULEVARD, LEFT INTO ASHSTEAD ROAD, RIGHT INTO MAIN ROAD TO REGENT STREET, RIGHT INTO QUEENS ROAD SEA POINT AND RETURN AS FOLLOWS: INTO REGENT STREET, INTO MAIN ROAD, ALONG MAIN ROAD WHICH BECOMES SOMERSET ROAD, LEFT INTO BUITENGRACHT STREET, RIGHT INTO HANS STRIJDOM AVE, LEFT INTO HEERENGRACHT, RIGHT INTO HERTZOG BOULEVARD, RIGHT INTO OSWALD PIROW STREET, RIGHT INTO TOP DECK CAPE TOWN RAILWAY STATION, LEFT INTO OSWALD PIROW STREET, RIGHT INTO EASTERN BOULEVARD, SETTLERS WAY, N2, MEW WAY, LANSDOWNE ROAD TO SITE C KHAYELITSHA, SUBJECT TO THE FOLLOWING CONDITIONS: 1) THAT PASSENGERS ARE NOT PICKED UP IN SEA POINT, 2) SUBJECT TO THE CONDITION THAT PASSENGERS ARE ONLY PICKED UP AT TOP DECK CAPE TOWN RAILWAY STATION ON THE RETURN JOURNEY AND 3) SUBJECT TO THE CONDITION THAT NO PASSENGERS ARE SET DOWN OR PICKED-UP ON WESTERN BOULEVARD. ADDITIONAL AUTHORITY _____ E98-KHAYELITSHA - UMTATA _____ FROM THE TAXI RANK AT THE TREK GARAGE IN LANSDOWNE ROAD KHAYELITSHA, LEFT INTO MEW WAY, LEFT ONTO R300, ONTO N1, ALONG N1 TO BEAUFORT WEST, INTO DONKIN STREET, RIGHT INTO VOORTREKKER STREET, INTO R61, ALONG R61 TO ABERDEEN, LEFT ONTO R57 TO GRAAFF REINET, THEN ALONG THE R61 TO QUEENSTOWN, RIGHT INTO ROBERTSON ROAD, RIGHT INTO CALDERWOOD STREET TO TAXI RANK IN CALDERWOOD STREET QUEENSTOWN, INTO R61 TO TAXI RANK IN UMTATA AND RETURN ALONG THE SAME ROUTE. 060-KHAYELITSHA - MDANTSANE _____

FROM KHAYELITSHA LEFT INTO MEW WAY, LEFT ONTO R300, RIGHT ONTO N1 ALONG N1

TO BEAUFORT WEST RIGHT ONTO R61 TO ABERDEEN, RIGHT ONTO R63 TO KEISKAMMAHOEK, PROCEED ALONG R352 TO TANDALA, LEFT ONTO N2 TO KING WILLIAMS TOWN, RIGHT INTO WELLINGTON STREET TO TAXI RANK IN KING WILLIAMS TOWN, MDANTSANE AND RETURN THE SAME ROUTE. 061-KHAYELITSHA - MDANTSANE _____ FROM KHAYELITSHA LEFT INTO MEW WAY, RIGHT ONTO N2, PAST SOMERSET WEST, GRABOUW, CALEDON, SWELLENDAM, RIVERSDALE, GEORGE, KNYSNA, HUMANSDORP, PORT ELIZABETH, GRAHAMSTOWN TO FISH RIVER NEAR PEDDIE AND RAY TO KING WILLIAMS TOWN MDANTSANE AND RETURN THE SAME ROUTE. E97-KHAYELITSHA - MDANTSANE _____ FROM TAXI RANK AT THE TREK GARAGE IN KHAYELITSHA, INTO LANSDOWNE ROAD, LEFT INTO MEW WAY, RIGHT ONTO N2, ALONG N2 TO PORT ELIZABETH, INTO R72, ALONG R72 TO TAXI RANK IN MDANTSANE AND RETURN ALONG THE SAME ROUTE SUBJECT TO THE CONDITION THAT ON THE FORWARD JOURNEY NO PASSENGERS ARE PICKED -UP AFTER LEAVING KHAYELITSHA AND ON THE RETURN JOURNEY NO PASSENGERS ARE DROPPED-OFF BEFORE REACHING KHAYELITSHA. M51-KHAYELITSHA - MATATIELE _____ FROM TAXI RANK AT THE TREK GARAGE IN LANSDOWNE ROAD KHAYELITSHA, LEFT TNTO MEW-WAY, LEFT ONTO R300, ONTO N1 ALONG N1 TO BEAUFORT WEST, INTO DONKIN STREET, RIGHT INTO VOORTREKKER STREET, INTO R61 TO ABERDEEN, LEFT ONTO R57 TO GRAAF REINET, LEFT ONTO N10 TO MIDDELBURG, LEFT ONTO R58 TO STEYNSBURG, MOLTENO, DORDRECHT, ELLIOT, INDWE, MACLAER, MOUNT FLETCHER STRAIGHT TO MATATIELE AND RETURN THE SAME ROUTE. E20-KHAYELITSHA - TSOLO _____ FROM TAXI RANK AT THE TREK GARAGE KHAYELITSHA, INTO LANSDOWNE ROAD, LEFT INTO MEW WAY, LEFT ONTO N2, ALONG N2, LEFT ONTO R300 TOWARDS N1, ONTO N1, ALONG N1 TO RICHMOND, RIGHT ONTO R398, ALONG R398 TO MIDDELBURG, ONTO R56, ALONG R56 TO INDWE, RIGHT ONTO R396, ALONG R396 TO TAXI RANK AT TSOLO AND RETURN ALONG THE SAME ROUTE. F61-KHAYELITSHA - TELLE BRIDGE _____ FROM TAXI RANK AT TREK GARAGE IN LANSDOWNE ROAD KHAYELITSHA, LEFT INTO MEW WAY, LEFT ONTO N2, ALONG N2 TO R300, ONTO R300 TO N1, ONTO N1 TO COLESBERG, RIGHT ONTO R58 TO LADY GREY, RIGHT ONTO R393 TO STERKSPRUIT ONTO PALMIET AΤ TELLE BRIDGE AND RETURN ALONG THE SAME ROUTE. L80-KHAYELITSHA - WILLOWVALE _____ FROM TAXI RANK AT THE TREK GARAGE IN LANSDOWNE ROAD KHAYELITSHA, LEFT MEW WAY, LEFT ONTO R300, ONTO N1 ALONG N1 TO BEAUFORT WEST, INTO DONKIN STREET, RIGHT INTO VOORTREKKER STREET, INTO R61, ALONG R61 TO ABERDEEN, LEFT ONTO R57 TO GRAAFF REINET, THEN ALONG THE R61 TO QUEENSTOWN, COFIMVABA, TSOMO, NGQAMAKHWE, BUTTERWORTH, IDUTYWA STRAIGHT TO WILLOWVALE

AND RETURN. 537 KHAYELITSHA - EAST LONDON _____ FROM THE TREK GARAGE IN LANSDOWNE ROAD KHAYELITSHA, LEFT INTO MEW WAY, LEFT ONTO N2, LEFT ONTO R300, ONTO N1, ALONG N1 UNTIL BEAUFORT WEST, RIGHT TNTO R61, ALONG R61 TOWARDS GRAAFF REINETTE, TURN RIGHT TO PORT ELIZABETH, THROUGH JANSENVILLE, SOMERSET EAST, ADELAIDE, FORT BEAUFORT, MADALA, ALICE. KING WILLIAMS TOWN TO EAST LONDON AND RETURN ALONG THE SAME ROUTE. C38-KHAYELITSHA - QUEENSTOWN _____ FROM THE TAXI RANK AT THE TREK GARAGE IN LANSDOWNE ROAD KHAYELITSHA, LEFT INTO MEW WAY, LEFT ONTO R300, ONTO N1, ALONG N1 TO BEAUFORT WEST, INTO DONKIN STREET, RIGHT INTO VOORTREKKER STREET, INTO R61, ALONG R61 TO ABERDEEN, LEFT ONTO R57 TO GRAAFF REINET, THEN ALONG THE R61 TO QUEENSTOWN, RIGHT INTO ROBERTSON ROAD, RIGHT INTO CALDERWOOD STREET TO TAXI RANK IN CALDERWOOD STREET QUEENSTOWN AND RETURN ALONG THE SAME ROUTE. F55-KHAYELITSHA - KING WILLIAMSTOWN _____ FROM TAXI RANK AT THE TREK GARAGE IN KHAYELITSHA, INTO LANSDOWNE ROAD, LEFT INTO MEW WAY, RIGHT ONTO N2, ALONG N2 TO KING WILLIAMSTOWN AND RETURN ALONG THE SAME ROUTE. L79-KHAYELITSHA - LADY FRERE _____ FROM TAXI RANK AT THE TREK GARAGE IN LANSDOWNE ROAD KHAYELITSHA, LEFT INTO MEW WAY, LEFT ONTO R300, ONTO N1 ALONG N1 TO BEAUFORT WEST INTO DONKIN STREET, RIGHT INTO VOORTREKKER STREET, INTO R61, ALONG R61 TO ABERDEEN, LEFT ONTO R57 TO GRAAF REINET, THEN ALONG THE R61 TO QUEENSTOWN, STRAIGHT TO LADY FRERE AND RETURN THE SAME ROUTE. E9-KHAYELITSHA - EAST LONDON _____ FROM TAXI RANK AT THE TREK GARAGE IN KHAYELITSHA, INTO LANSDOWNE ROAD, LEFT INTO MEW WAY, RIGHT ONTO N2, ALONG N2 TO KING WILLIAMSTOWN, ALONG N2 TO THE AMALINDA OFF-RAMP IN EAST LONDON, PROCEED ALONG THE OFF-RAMP TO THE STOP STREET, TURN RIGHT INTO VOORTREKKER ROAD AND PROCEED ALONG VOORTREKKER ROAD WHICH BECOMES AMALINDA MAIN ROAD TO THE FRERE HOSPITAL, TURN RIGHT INTO LENNOX ROAD AND PROCEED TO THE 4 WAY STOP AT THE ORIENTAL PLAZA PROCEED ALONG MILNER ROAD TO THE STOP STREET, TURN RIGHT INTO ST. JOHN'S ROAD TO THE ROBOT, THEN TURN LEFT INTO NORT WEST EXPRESS WAY, PROCEED ALONG NORTH WEST EXPRESS WAY WHICH BECOMES BUFFALO STREET, TURN INTO EAST LONDON TAXI CITY RANK AND RETURN. KHAYELITSHA - JOHNANNESBURG FROM KHAYELITSHA INTO MEW WAY, RIGHT INTO N2 LEFT TO R300 ONTO N1 ALONG N1TO LAINGSBURG, BEAUFORT WEST STRAIGHT INTO N1, THREE SISTER, TURN LEFT N12

VICTORIA WEST BRITSTOWN, HOPE TOWN, BLOEMHOF, KIMBERLEY, WARRENTON, HOPSTAD, VENTERSDORP, POTCHEFSTROOM, JOHANNESBURG AND RETURN.

OP.8246322. (2) FLEPU LIBALELE SKINNER LS ID NO 4509305427086. (3) DISTRICT: WYNBERG. POSTAL ADDRESS: 117 MEMANI STREET, NEW CROSS ROADS, 7784 C/O CODETA - KHAYELITSHA CODETA KUWAIT RANK; SOLOMON, TSHUKU AVE; TRUST FUND OFFICE, SITE C; KHAYELITSHA, 7784. (4) ADDITIONAL AUTHORITY, PERMIT NO. 502012/7 FROM FLEPU LIBALELE SKINNER LS (14 X PASSENGERS, DISTRICT: WYNBERG). (5) 1 X 14 PASSENGERS. (6) THE CONVEYANCE OF TAXI PASSENGERS. (7) AUTHORITY:

Permit No. 502012/7 607 KHAYELITSHA - CAPE TOWN

FROM TAXI RANK AT SITE C, KHAYELITSHA, RIGHT INTO HOZA STREET, LEFT INTO LANSDOWNE ROAD TOWARDS MEW WAY, LEFT AT TRAFFIC SIGNAL AT MEW WAY, LEFT ONTO N2, PROCEED ALONG N2 WHICH BECOMES SETTLERS WAY, ALONG SETTLERS WAY, INTO EASTERN BOULEVARD, LEFT INTO OSWALD PIROW STREET, RIGHT INTO TOP DECK CAPE TOWN RAILWAY STATION CAPE TOWN AND RETURN ALONG THE SAME ROUTE SUBJECT TO THE CONDITION THAT ON THE FORWARD JOURNEY NO PASSENGERS ARE PICKED-UP OR SET DOWN AFTER THE VEHICLE HAS LEFT KHAYELITSHA AND ONLY DROPPED-OFF AT TOP DECK CAPE TOWN RAILWAY STATION AND ON THE RETURN JOURNEY NO PASSENGERS BE PICKED-UP AFTER LEAVING TOP DECK CAPE TOWN RAILWAY STATION AND ONLY DROPPED-OFF AFTER REACHING KHAYELITSHA.

D27 KHAYELITSHA - SEA POINT

FROM TAXI RANK AT SITE C KHAYELITSHA, LEFT INTO LANSDOWNE ROAD, LEFT INTO MEW WAY, LEFT ONTO N2, PROCEED ALONG N2 WHICH BECOMES SETTLERS WAY, ALONG SETTLERS WAY, INTO EASTERN BOULEVARD, INTO TABLE BAY BOULEVARD, INTO BUITENGRACHT STREET, RIGHT INTO SOMERSET ROAD, ALONG MAIN ROAD, INTO REGENT STREET SEA POINT AND RETURN AS FOLLOWS: INTO REGENT STREET, INTO MAIN ROAD, INTO SOMERSET ROAD, LEFT INTO BUITENGRACHT STREET, RIGHT INTO HANS STRIJDOM AVENUE, LEFT INTO HEERENGRACHT ROAD, RIGHT INTO HERTZOG BOULEVARD, RIGHT INTO OSWALD PIROW STREET, RIGHT INTO TOP DECK CAPE TOWN RAILWAY STATION CAPE TOWN, LEFT INTO OSWALD PIROW STREET, RIGHT INTO EASTERN BOULEVARD, INTO SETTLERS WAY, INTO MEW WAY, INTO LANSDOWNE ROAD TO TAXI RANK AT SITE C KHAYELITSHA SUBJECT TO THE FOLLOWING CONDITIONS: 1) THAT PASSENGERS ARE NOT PICKED UP IN SEA POINT, 2) SUBJECT TO THE CONDITION THAT PASSENGERS ARE ONLY PICKED UP AT TOP DECK CAPE TOWN RAILWAY STATION ON THE RETURN JOURNEY AND 3) SUBJECT TO THE CONDITION THAT NO PASSENGERS ARE SET DOWN OR PICKED-UP ON WESTERN BOULEVARD.

473 KHAYELITSHA -SEA POINT

FROM TAXI RANK AT SITE C KHAYELITSHA, LEFT INTO LANSDOWNE ROAD TOWARDS NEW WAY, LEFT AT TRAFFIC SIGNAL AT MEW WAY, LEFT ONTO N2, PROCEED ALONG N2 WHICH BECOMES SETTLERS WAY, ALONG SETTLERS WAY, EASTERN BOULEVARD, INTO TABLE BAY BOULEVARD, RIGHT INTO WESTERN BOULEVARD, ALONG WESTERN BOULEVARD, LEFT INTO ASHSTEAD ROAD, RIGHT INTO MAIN ROAD TO RIGHT INTO QUEENS ROAD SEA POINT AND RETURN AS FOLLOWS: INTO REGENT STREET, INTO MAIN ROAD, ALONG MAIN ROAD WHICH BECOMES SOMERSET ROAD, LEFT INTO BUITENGRACHT STREET, RIGHT INTO HANS STRIJDOM AVE, LEFT INTO HEERENGRACHT, RIGHT INTO HERTZOG BOULEVARD, RIGHT INTO OSWALD PIROW STREET, RIGHT INTO TOP DECK CAPE TOWN RAILWAY STATION, LEFT INTO OSWALD PIROW STREET, RIGHT INTO EASTERN BOULEVARD, SETTLERS WAY, N2, MEW WAY, LANSDOWNE ROAD TO SITE C KHAYELITSHA. ALONG MAIN ROAD WHICH BECOMES SOMERSET ROAD, LEFT INTO BUITENGRACHT STREET, RIGHT INTO HANS STRIJDOM AVE, LEFT INTO HEERENGRACHT, RIGHT INTO HERTZOG BOULEVARD, RIGHT INTO OSWALD PIROW STREET, RIGHT INTO TOP DECK CAPE TOWN RAILWAY STATION, LEFT INTO OSWALD PIROW STREET, RIGHT INTO EASTERN BOULEVARD, SETTLERS WAY, N2, MEW WAY, LANSDOWNE ROAD TO SITE C, KHAYELITHSA, SUBJECT TO THE CONDITION THAT PASSENGERS ARE NOT PICKED UP ΙN THE SEA POINT AND SUBJECT FURTHER TO THE CONDITION THAT PASSENGERS ARE ONLY PICKED UP AT TOP DECK CAPE TOWN RAILWAY STATION ON THE RETURN JOURNEY. E79 KUWAIT - HARARE _____ FROM SITE C KUWAIT RANK, LEFT INTO SOLOMON TSHUKU, LEFT INTO MAPHONGWANA AVENUE, RIGHT INTO LANSDOWNE ROAD VIA LUZUKO AND DRIFTSAND OLD FAURE ROAD BACK INTO LANSDOWNE ROAD, RIGHT INTO MEW WAY, LEFT INTO PAMA ROAD, RIGH TINTO KUSASA ROAD, RIGHT INTO MAKABENI ROAD, LEFT INTO SPINE ROAD, LEFT INTO NTLAZANE ROAD, RIGHT INTO STEVE BIKO ROAD LEFT INTO BUKWAYO ROAD, RIGHT INTO NCUMO ROAD, RIGHT INTO FUNZA STREET VIA KUYASA INTO WALTER SISULU ROAD VIA MAKAYA OSCAR MPETHA INTO TAMBO ROAD INTO BATANDWA NDONDO ROAD TO HARARE AND RETURN VIA THE SAME ROUTE. E80 KUWAIT - MAKAZA _____ FROM SITE C KUWAIT RANK, LEFT INTO SOLOMON TSHUKU LEFT INTO MAPHONGWANA AVENUE, RIGHT INTO LANSDOWNE ROAD VIA LUZUKO AND DRIFTSAND OLD FAURE ROAD BACK INTO LANSDOWNE ROAD, RIGHT INTO MEW WAY, LEFT INTO PAMA ROAD,, RIGHT INTO KUSASA ROAD, RIGHT INTO MAKABENI ROAD, LEFT INTO SPINE ROAD INTO LWANDLE DRIVE, INTO ALBERTINA SISULU INTO MONGEZI ROAD, INTO LAWULO, RIGHT INTO LANSDOWNE INTO TUTU AVENUE, RIGHT INTO LANSDOWNE ROAD, LEFT INTO LINDELA ROAD TO MAKAZA AND RETURN VIA THE SAME ROUTE. E81 KUWAIT - MACASSAR _____ FROM SITE C KUWAIT RANK, RIGHT INTO SOLOMON TSHUKU, LEFT INTO LANSDOWNE ROAD, RIGHT INTO MEW WAY, LEFT INTO PAMA ROAD LEFT INTO BONGA DRIVE (M45) INTO SULANI DRIVE, INTO NYATHI AVENUE INTO LANSDOWNE ROAD RIGHT INTO FUKUTHA ROAD INTO CEKECHA ROAD TO MACASSAR AND RETURN VIA THE SAME ROUTE. ADDITIONAL AUTHORITY _____ E98-KHAYELITSHA - UMTATA _____ FROM THE TAXI RANK AT THE TREK GARAGE IN LANSDOWNE ROAD KHAYELITSHA, LEFT INTO MEW WAY, LEFT ONTO R300, ONTO N1, ALONG N1 TO BEAUFORT WEST, INTO DONKIN STREET, RIGHT INTO VOORTREKKER STREET, INTO R61, ALONG R61 TO ABERDEEN, LEFT ONTO R57 TO GRAAFF REINET, THEN ALONG THE R61 TO OUEENSTOWN. RIGHT INTO ROBERTSON ROAD, RIGHT INTO CALDERWOOD STREET TO TAXI RANK IN CALDERWOOD STREET QUEENSTOWN, INTO R61 TO TAXI RANK IN UMTATA AND RETURN ALONG THE SAME ROUTE. 060-KHAYELITSHA - MDANTSANE _____

FROM KHAYELITSHA LEFT INTO MEW WAY, LEFT ONTO R300, RIGHT ONTO N1 ALONG Ν1 TO BEAUFORT WEST RIGHT ONTO R61 TO ABERDEEN, RIGHT ONTO R63 TO KEISKAMMAHOEK, PROCEED ALONG R352 TO TANDALA, LEFT ONTO N2 TO KING WILLIAMS TOWN, RIGHT INTO WELLINGTON STREET TO TAXI RANK IN KING WILLIAMS TOWN, MDANTSANE AND RETURN THE SAME ROUTE. 061-KHAYELITSHA - MDANTSANE _____ FROM KHAYELITSHA LEFT INTO MEW WAY, RIGHT ONTO N2, PAST SOMERSET WEST, GRABOUW, CALEDON, SWELLENDAM, RIVERSDALE, GEORGE, KNYSNA, HUMANSDORP, PORT ELIZABETH, GRAHAMSTOWN TO FISH RIVER NEAR PEDDIE AND RAY TO KING WILLIAMS TOWN MDANTSANE AND RETURN THE SAME ROUTE. E97-KHAYELITSHA - MDANTSANE _____ FROM TAXI RANK AT THE TREK GARAGE IN KHAYELITSHA, INTO LANSDOWNE ROAD, LEFT INTO MEW WAY, RIGHT ONTO N2, ALONG N2 TO PORT ELIZABETH, INTO R72, ALONG R72 TO TAXI RANK IN MDANTSANE AND RETURN ALONG THE SAME ROUTE SUBJECT TO THE CONDITION THAT ON THE FORWARD JOURNEY NO PASSENGERS ARE PICKED -UP AFTER LEAVING KHAYELITSHA AND ON THE RETURN JOURNEY NO PASSENGERS ARE DROPPED-OFF BEFORE REACHING KHAYELITSHA. M51-KHAYELITSHA - MATATIELE _____ FROM TAXI RANK AT THE TREK GARAGE IN LANSDOWNE ROAD KHAYELITSHA, LEFT TNTO MEW-WAY, LEFT ONTO R300, ONTO N1 ALONG N1 TO BEAUFORT WEST, INTO DONKIN STREET, RIGHT INTO VOORTREKKER STREET, INTO R61 TO ABERDEEN, LEFT ONTO R57 TO GRAAF REINET, LEFT ONTO N10 TO MIDDELBURG, LEFT ONTO R58 TO STEYNSBURG. MOLTENO, DORDRECHT, ELLIOT, INDWE, MACLAER, MOUNT FLETCHER STRAIGHT TO MATATIELE AND RETURN THE SAME ROUTE. E20-KHAYELITSHA - TSOLO _____ FROM TAXI RANK AT THE TREK GARAGE KHAYELITSHA, INTO LANSDOWNE ROAD, LEFT INTO MEW WAY, LEFT ONTO N2, ALONG N2, LEFT ONTO R300 TOWARDS N1, ONTO N1, ALONG N1 TO RICHMOND, RIGHT ONTO R398, ALONG R398 TO MIDDELBURG, ONTO R56, ALONG R56 TO INDWE, RIGHT ONTO R396, ALONG R396 TO TAXI RANK AT TSOLO AND RETURN ALONG THE SAME ROUTE. F61-KHAYELITSHA - TELLE BRIDGE -------FROM TAXI RANK AT TREK GARAGE IN LANSDOWNE ROAD KHAYELITSHA, LEFT INTO MEW WAY, LEFT ONTO N2, ALONG N2 TO R300, ONTO R300 TO N1, ONTO N1 TO COLESBERG, RIGHT ONTO R58 TO LADY GREY, RIGHT ONTO R393 TO STERKSPRUIT ONTO PALMIET AT TELLE BRIDGE AND RETURN ALONG THE SAME ROUTE. L80-KHAYELITSHA - WILLOWVALE ------FROM TAXI RANK AT THE TREK GARAGE IN LANSDOWNE ROAD KHAYELITSHA, LEFT INTO MEW WAY, LEFT ONTO R300, ONTO N1 ALONG N1 TO BEAUFORT WEST, INTO DONKIN STREET, RIGHT INTO VOORTREKKER STREET, INTO R61, ALONG R61 TO ABERDEEN, LEFT ONTO R57 TO GRAAFF REINET, THEN ALONG THE R61 TO QUEENSTOWN,

COFIMVABA, TSOMO, NGQAMAKHWE, BUTTERWORTH, IDUTYWA STRAIGHT TO WILLOWVALE AND RETURN. 537 KHAYELITSHA - EAST LONDON _____ FROM THE TREK GARAGE IN LANSDOWNE ROAD KHAYELITSHA, LEFT INTO MEW WAY, LEFT ONTO N2, LEFT ONTO R300, ONTO N1, ALONG N1 UNTIL BEAUFORT WEST, RIGHT INTO R61, ALONG R61 TOWARDS GRAAFF REINETTE, TURN RIGHT TO PORT ELIZABETH, THROUGH JANSENVILLE, SOMERSET EAST, ADELAIDE, FORT BEAUFORT, MADALA, ALICE, KING WILLIAMS TOWN TO EAST LONDON AND RETURN ALONG THE SAME ROUTE. C38-KHAYELITSHA - QUEENSTOWN _____ FROM THE TAXI RANK AT THE TREK GARAGE IN LANSDOWNE ROAD KHAYELITSHA, LEFT INTO MEW WAY, LEFT ONTO R300, ONTO N1, ALONG N1 TO BEAUFORT WEST, INTO DONKIN STREET, RIGHT INTO VOORTREKKER STREET, INTO R61, ALONG R61 TO ABERDEEN, LEFT ONTO R57 TO GRAAFF REINET, THEN ALONG THE R61 TO QUEENSTOWN, RIGHT INTO ROBERTSON ROAD, RIGHT INTO CALDERWOOD STREET TO TAXI RANK IN CALDERWOOD STREET QUEENSTOWN AND RETURN ALONG THE SAME ROUTE. F55-KHAYELITSHA - KING WILLIAMSTOWN _____ FROM TAXI RANK AT THE TREK GARAGE IN KHAYELITSHA, INTO LANSDOWNE ROAD, LEFT INTO MEW WAY, RIGHT ONTO N2, ALONG N2 TO KING WILLIAMSTOWN AND RETURN ALONG THE SAME ROUTE. L79-KHAYELITSHA - LADY FRERE _____ FROM TAXI RANK AT THE TREK GARAGE IN LANSDOWNE ROAD KHAYELITSHA, LEFT INTO MEW WAY, LEFT ONTO R300, ONTO N1 ALONG N1 TO BEAUFORT WEST INTO DONKIN STREET, RIGHT INTO VOORTREKKER STREET, INTO R61, ALONG R61 TO ABERDEEN, LEFT ONTO R57 TO GRAAF REINET, THEN ALONG THE R61 TO QUEENSTOWN, STRAIGHT TO LADY FRERE AND RETURN THE SAME ROUTE. E9-KHAYELITSHA - EAST LONDON _____ FROM TAXI RANK AT THE TREK GARAGE IN KHAYELITSHA, INTO LANSDOWNE ROAD, LEFT INTO MEW WAY, RIGHT ONTO N2, ALONG N2 TO KING WILLIAMSTOWN, ALONG N2 TO THE AMALINDA OFF-RAMP IN EAST LONDON, PROCEED ALONG THE OFF-RAMP TO THE STOP STREET, TURN RIGHT INTO VOORTREKKER ROAD AND PROCEED ALONG VOORTREKKER ROAD WHICH BECOMES AMALINDA MAIN ROAD TO THE FRERE HOSPITAL, TURN RIGHT INTO LENNOX ROAD AND PROCEED TO THE 4 WAY STOP AT THE ORIENTAL PLAZA, PROCEED ALONG MILNER ROAD TO THE STOP STREET, TURN RIGHT INTO ST. JOHN'S ROAD TO THE ROBOT, THEN TURN LEFT INTO NORT WEST EXPRESS WAY, PROCEED ALONG NORTH WEST EXPRESS WAY WHICH BECOMES BUFFALO STREET, TURN INTO EAST LONDON TAXI CITY RANK AND RETURN. KHAYELITSHA - JOHNANNESBURG _____ FROM KHAYELITSHA INTO MEW WAY, RIGHT INTO N2 LEFT TO R300 ONTO N1 ALONG N1 TO LAINGSBURG, BEAUFORT WEST STRAIGHT INTO N1, THREE SISTER, TURN LEFT

N12

VICTORIA WEST BRITSTOWN, HOPE TOWN, BLOEMHOF, KIMBERLEY, WARRENTON, HOPSTAD, VENTERSDORP, POTCHEFSTROOM, JOHANNESBURG AND RETURN. OP.8246329. (2) NGQAQHU ZIFUYELE Z ID NO 6605105802086. (3) DISTRICT: WYNBERG. POSTAL ADDRESS: C125A SITE C, KHAYELITSHA, 7784 C/O CODETA -KHAYELITSHA CODETA KUWAIT RANK; SOLOMON, TSHUKU AVE; TRUST FUND OFFICE, SITE C; KHAYELITSHA, 7784. (4) ADDITIONAL AUTHORITY, PERMIT NO. 1716657/2 FROM NGQAQHU ZIFUYELE Z (13 X PASSENGERS, DISTRICT: WYNBERG). (5) 1 X 13 PASSENGERS. (6) THE CONVEYANCE OF TAXI PASSENGERS. (7) AUTHORITY: Permit No. 1716657/2 473 KHAYELITSHA - SEA POINT ------FROM TAXI RANK AT SITE C KHAYELITSHA, LEFT INTO LANSDOWNE ROAD TOWARDS MEW WAY, LEFT AT TRAFFIC SIGNAL AT MEW WAY, LEFT ONTO N2, PROCEED ALONG N2 WHICH BECOMES SETTLERS WAY, ALONG SETTLERS WAY, EASTERN BOULEVARD, INTO TABLE BAY BOULEVARD, RIGHT INTO WESTERN BOULEVARD, ALONG WESTERN BOULEVARD, LEFT INTO ASHSTEAD ROAD, RIGHT INTO MAIN ROAD TO REGENT STREET, RIGHT TNTO QUEENS ROAD SEA POINT AND RETURN AS FOLLOWS: INTO REGENT STREET, INTO MATN ROAD, ALONG MAIN ROAD WHICH BECOMES SOMERSET ROAD, LEFT INTO BUITENGRACHT STREET, RIGHT INTO HANS STRIJDOM AVE, LEFT INTO HEERENGRACHT, RIGHT INTO HERTZOG BOULEVARD, RIGHT INTO OSWALD PIROW STREET, RIGHT INTO TOP DECK CAPE TOWN RAILWAY STATION, LEFT INTO OSWALD PIROW STREET, RIGHT INTO EASTERN BOULEVARD, SETTLERS WAY, N2, MEW WAY, LANSDOWNE ROAD TO SITE C KHAYELITSHA.SUBJECT ΤO THE FOLLOWING CONDITION: 1) THAT PASSENGERS ARE NOT PICKED UP IN SEA POINT, 2) SUBJECT TO THE CONDITION THAT PASSENGERS ARE ONLY PICKED UP AT TOP DECK CAPE TOWN RAILWAY STATION ON THE RETURN JOURNEY AND 3) SUBJECT TO THE CONDITION THAT NO PASSENGERS ARE SET DOWN OR PICKED-UP ON WESTERN BOULEVARD. 607 KHAYELITSHA - CAPE TOWN _____ FROM TAXI RANK AT SITE C, KHAYELITSHA, RIGHT INTO HOZA STREET, LEFT INTO LANSDOWNE ROAD TOWARDS MEW WAY, LEFT AT TRAFFIC SIGNAL AT MEW WAY, LEFT ONTO N2, PROCEED ALONG N2 WHICH BECOMES SETTLERS WAY, ALONG SETTLERS WAY, INTO EASTERN BOULEVARD, LEFT INTO OSWALD PIROW STREET, RIGHT INTO TOP DECK CAPE TOWN RAILWAY STATION CAPE TOWN AND RETURN ALONG THE SAME ROUTE SUBJECT TO THE CONDITION THAT ON THE FORWARD JOURNEY NO PASSENGERS ARE PICKED-UP OR SET DOWN AFTER THE VEHICLE HAS LEFT KHAYELITSHA AND ONLY DROPPED-OFF AT TOP DECK CAPE TOWN RAILWAY STATION AND ON THE RETURN JOURNEY NO PASSENGERS BE PICKED-UP AFTER LEAVING TOP DECK CAPE TOWN RAILWAY STATION AND ONLY DROPPED-OFF AFTER REACHING KHAYELITSHA. D27 KHAYELITSHA - SEA POINT FROM TAXI RANK AT SITE C KHAYELITSHA, LEFT INTO LANSDOWNE ROAD, LEFT INTO MEW WAY, LEFT ONTO N2, PROCEED ALONG N2 WHICH BECOMES SETTLERS WAY, ALONG

SETTLERS WAY, INTO EASTERN BOULEVARD, INTO TABLE BAY BOULEVARD, INTO

BUITENGRACHT STREET, RIGHT INTO SOMERSET ROAD, ALONG MAIN ROAD, INTO REGENT STREET SEA POINT AND RETURN AS FOLLOWS: INTO REGENT STREET, INTO MAIN ROAD, INTO SOMERSET ROAD, LEFT INTO BUITENGRACHT STREET, RIGHT INTO HANS STRIJDOM AVE, LEFT INTO HEERENGRACHT ROAD, RIGHT INTO HERTZOG BOULEVARD, RIGHT INTO OSWALD PIROW STREET, RIGHT INTO TOP DECK CAPE TOWN RAILWAY STATION CAPE TOWN, LEFT INTO OSWALD PIROW STREET, RIGHT INTO EASTERN BOULEVARD, INTO SETTLERS WAY. INTO MEW WAY, INTO LANSDOWNE ROAD TO TAXI RANK AT SITE C KHAYELITSHA. E79 KUWAIT - HARARE _____ FROM TAXI RANK IN SITE C KUWAIT, LEFT INTO SOLOMON TSHUKU STREET, LEFT TNTO MAPHONGWANA AVE, RIGHT INTO LANSDOWNE ROAD, INTO LUZUKO AND DRIFTSAND, TNTO OLD FAURE ROAD, BACK INTO LANSDOWNE ROAD, RIGHT INTO MEW WAY, LEFT INTO PAMA ROAD, RIGHT INTO KUSANA ROAD, RIGHT INTO MAKABENI ROAD, LEFT INTO SPINE ROAD, LEFT INTO NTLAZANE ROAD, RIGHT INTO STEVE BIKO ROAD, LEFT INTO BUKWAYO ROAD, RIGHT INTO NCUMO ROAD, RIGHT INTO FUNZA STREET, INTO KUYASA, INTO WALTER SISULU ROAD, INTO MAKAYA OSCAR MPETHA, INTO TAMBO ROAD, INTO BATANDWA NDONDO ROAD TO HARARE AND RETURN ALONG THE SAME ROUTE. E80 KUWAIT - MAKAZA _____ FROM TAXI RANK IN SITE C KUWAIT, LEFT INTO SOLOMON TSHUKU STREET, LEFT INTO MAPHONGWANA AVE, RIGHT INTO LANSDOWNE ROAD, INTO LUZUKO AND DRIFTSAND, TNTO OLD FAURE ROAD, BACK INTO LANSDOWNE ROAD, RIGHT INTO MEW WAY, LEFT INTO PAMA ROAD, RIGHT INTO KUSANA ROAD, RIGHT INTO MAKABENI ROAD, LEFT INTO SPINE ROAD, INTO LWANDLE DRIVE, INTO ALBERTINA SISULU, INTO MONGEZI ROAD, INTO LAWULO, RIGHT INTO LANSDOWNE ROAD, INTO TUTU AVE, RIGHT INTO LINDELA ROAD TO MAKAZA AND RETURN ALONG THE SAME ROUTE. E81 KUWAIT - MACASSAR _____ FROM TAXI RANK IN SITE C KUWAIT, RIGHT INTO SOLOMON TSHUKU STREET, LEFT INTO LANSDOWNE ROAD, RIGHT INTO MEW WAY, LEFT INTO PAMA ROAD, LEFT INTO BONGA DRIVE (M45), INTO SULANI DRIVE, INTO NYATHI AVE, INTO LANSDOWNE ROAD, RIGHT INTO FUKUTHA ROAD, INTO CEKECHA ROAD TO MACASSAR AND RETURN ALONG THE SAME ROUTE. ADDITIONAL AUTHORITY _____ L80 KHAYELITSHA - WILLOWVALE FROM TAXI RANK AT THE TREK GARAGE IN LANSDOWNE ROAD KHAYELITSHA, LEFT TNTO MEW WAY, LEFT ONTO R300, ONTO N1 ALONG N1 TO BEAUFORT WEST, INTO DONKIN STREET, RIGHT INTO VOORTREKKER STREET, INTO R61, ALONG R61 TO ABERDEEN, LEFT ONTO R57 TO GRAAFF REINET, THEN ALONG THE R61 TO QUEENSTOWN, COFIMVABA, TSOMO, NGQAMAKHWE, BUTTERWORTH, IDUTYWA STRAIGHT TO WILLOWVALE

206 No. 35418

QUEENSTOWN,

AND RETURN. 537 KHAYELITSHA - EAST LONDON FROM THE TREK GARAGE IN LANSDOWNE ROAD KHAYELITSHA, LEFT INTO MEW WAY, LEFT ONTO N2, LEFT ONTO R300, ONTO N1, ALONG N1 UNTIL BEAUFORT WEST, RIGHT INTO R61, ALONG R61 TOWARDS GRAAFF REINETTE, TURN RIGHT TO PORT ELIZABETH, THROUGH JANSENVILLE, SOMERSET EAST, ADELAIDE, FORT BEAUFORT, MADALA, ALICE, KING WILLIAMS TOWN TO EAST LONDON AND RETURN ALONG THE SAME ROUTE. C38 KHAYELITSHA - QUEENSTOWN -----FROM THE TAXI RANK AT THE TREK GARAGE IN LANSDOWNE ROAD KHAYELITSHA, LEFT INTO MEW WAY, LEFT ONTO R300, ONTO N1, ALONG N1 TO BEAUFORT WEST, INTO DONKIN STREET, RIGHT INTO VOORTREKKER STREET, INTO R61, ALONG R61 TO ABERDEEN, LEFT ONTO R57 TO GRAAFF REINET, THEN ALONG THE R61 TO OUEENSTOWN, RIGHT INTO ROBERTSON ROAD, RIGHT INTO CALDERWOOD STREET TO TAXI RANK IN CALDERWOOD STREET QUEENSTOWN AND RETURN ALONG THE SAME ROUTE. F55 KHAYELITSHA - KING WILLIAMSTOWN _____ FROM TAXI RANK AT THE TREK GARAGE IN KHAYELITSHA, INTO LANSDOWNE ROAD, LEFT INTO MEW WAY, RIGHT ONTO N2, ALONG N2 TO KING WILLIAMSTOWN AND RETURN ALONG THE SAME ROUTE. L79 KHAYELITSHA - LADY FRERE _____ FROM TAXI RANK AT THE TREK GARAGE IN LANSDOWNE ROAD KHAYELITSHA, LEFT TNTO MEW WAY, LEFT ONTO R300, ONTO N1 ALONG N1 TO BEAUFORT WEST INTO DONKIN STREET, RIGHT INTO VOORTREKKER STREET, INTO R61, ALONG R61 TO ABERDEEN, LEFT ONTO R57 TO GRAAF REINET, THEN ALONG THE R61 TO QUEENSTOWN, STRAIGHT TO LADY FRERE AND RETURN THE SAME ROUTE. E9 KHAYELITSHA - EAST LONDON _____ FROM TAXI RANK AT THE TREK GARAGE IN KHAYELITSHA, INTO LANSDOWNE ROAD, LEFT INTO MEW WAY, RIGHT ONTO N2, ALONG N2 TO KING WILLIAMSTOWN, ALONG N2 TO THE AMALINDA OFF-RAMP IN EAST LONDON, PROCEED ALONG THE OFF-RAMP TO THE STOP STREET, TURN RIGHT INTO VOORTREKKER ROAD AND PROCEED ALONG VOORTREKKER ROAD WHICH BECOMES AMALINDA MAIN ROAD TO THE FRERE HOSPITAL, TURN RIGHT INTO LENNOX ROAD AND PROCEED TO THE 4 WAY STOP AT THE ORIENTAL PLAZA, PROCEED ALONG MILNER ROAD TO THE STOP STREET, TURN RIGHT INTO ST. JOHN'S ROAD TO THE ROBOT, THEN TURN LEFT INTO NORTH WEST EXPRESS WAY, PROCEED ALONG NORTH WEST EXPRESS WAY WHICH BECOMES BUFFALO STREET, TURN INTO EAST LONDON TAXI CITY RANK AND RETURN. E98 KHAYELITSHA - UMTATA _____ FROM THE TAXI RANK AT THE TREK GARAGE IN LANSDOWNE ROAD KHAYELITSHA, LEFT INTO MEW WAY, LEFT ONTO R300, ONTO N1, ALONG N1 TO BEAUFORT WEST, INTO DONKIN STREET, RIGHT INTO VOORTREKKER STREET, INTO R61, ALONG R61 TO

ABERDEEN, LEFT ONTO R57 TO GRAAFF REINET, THEN ALONG THE R61 TO

RIGHT INTO ROBERTSON ROAD, RIGHT INTO CALDERWOOD STREET TO TAXI RANK IN CALDERWOOD STREET QUEENSTOWN, INTO R61 TO TAXI RANK IN UMTATA AND RETURN ALONG THE SAME ROUTE. 060 KHAYELITSHA - MDANTSANE _____ FROM KHAYELITSHA LEFT INTO MEW WAY, LEFT ONTO R300, RIGHT ONTO N1 ALONG Ν1 TO BEAUFORT WEST RIGHT ONTO R61 TO ABERDEEN, RIGHT ONTO R63 TO KEISKAMMAHOEK, PROCEED ALONG R352 TO TANDALA, LEFT ONTO N2 TO KING WILLIAMS TOWN, RIGHT INTO WELLINGTON STREET TO TAXI RANK IN KING WILLIAMS TOWN, MDANTSANE AND RETURN THE SAME ROUTE. 061 KHAYELITSHA - MDANTSANE _____ FROM KHAYELITSHA LEFT INTO MEW WAY, RIGHT ONTO N2, PAST SOMERSET WEST, GRABOUW, CALEDON, SWELLENDAM, RIVERSDALE, GEORGE, KNYSNA, HUMANSDORP, PORT ELIZABETH, GRAHAMSTOWN TO FISH RIVER NEAR PEDDIE AND RAY TO KING WILLIAMS TOWN MDANTSANE AND RETURN THE SAME ROUTE. E97 KHAYELITSHA - MDANTSANE _____ FROM TAXI RANK AT THE TREK GARAGE IN KHAYELITSHA, INTO LANSDOWNE ROAD, LEFT INTO MEW WAY, RIGHT ONTO N2, ALONG N2 TO PORT ELIZABETH, INTO R72, ALONG R72 TO TAXI RANK IN MDANTSANE AND RETURN ALONG THE SAME ROUTE SUBJECT TO THE CONDITION THAT ON THE FORWARD JOURNEY NO PASSENGERS ARE PICKED -UP AFTER LEAVING KHAYELITSHA AND ON THE RETURN JOURNEY NO PASSENGERS ARE DROPPED-OFF BEFORE REACHING KHAYELITSHA. M51 KHAYELITSHA - MATATIELE _____ FROM TAXI RANK AT THE TREK GARAGE IN LANSDOWNE ROAD KHAYELITSHA, LEFT INTO MEW-WAY, LEFT ONTO R300, ONTO N1 ALONG N1 TO BEAUFORT WEST, INTO DONKIN STREET, RIGHT INTO VOORTREKKER STREET, INTO R61 TO ABERDEEN, LEFT ONTO R57 TO GRAAF REINET, LEFT ONTO N10 TO MIDDELBURG, LEFT ONTO R58 TO STEYNSBURG, MOLTENO, DORDRECHT, ELLIOT, INDWE, MACLAER, MOUNT FLETCHER STRAIGHT TO MATATIELE AND RETURN THE SAME ROUTE. E20 KHAYELITSHA - TSOLO _____ FROM TAXI RANK AT THE TREK GARAGE KHAYELITSHA, INTO LANSDOWNE ROAD, LEFT INTO MEW WAY, LEFT ONTO N2, ALONG N2, LEFT ONTO R300 TOWARDS N1, ONTO N1, ALONG N1 TO RICHMOND, RIGHT ONTO R398, ALONG R398 TO MIDDELBURG, ONTO R56, ALONG R56 TO INDWE, RIGHT ONTO R396, ALONG R396 TO TAXI RANK AT TSOLO AND RETURN ALONG THE SAME ROUTE. F61 KHAYELITSHA - TELLE BRIDGE _____ FROM TAXI RANK AT TREK GARAGE IN LANSDOWNE ROAD KHAYELITSHA, LEFT INTO MEW WAY, LEFT ONTO N2, ALONG N2 TO R300, ONTO R300 TO N1, ONTO N1 TO COLESBERG, RIGHT ONTO R58 TO LADY GREY, RIGHT ONTO R393 TO STERKSPRUIT ONTO PALMIET ΑТ TELLE BRIDGE AND RETURN ALONG THE SAME ROUTE. KHAYELITSHA - EAST LONDON _____

FROM KHAYELITSHA, LEFT ONTO R300, ONTO N1, ALONG N1, TO BEAUFORT WEST, RIGHT INTO R61 TOWARDS GRAAF REINET, PEASTON, THROUGH JANSENVILLE, SOMERSET, BISHO, MDANTSANE, EAST LONDON AND RETURN THE SAME ROUTE. KHAYELITSHA - JOHNANNESBURG ------FROM KHAYELITSHA INTO MEW WAY, RIGHT INTO N2 LEFT TO R300 ONTO N1 ALONG Ν1 TO LAINGSBURG, BEAUFORT WEST STRAIGHT INTO N1, THREE SISTER, TURN LEFT N12 VICTORIA WEST BRITSTOWN, HOPE TOWN, BLOEMHOF, KIMBERLEY, WARRENTON, HOPSTAD, VENTERSDORP, POTCHEFSTROOM, JOHANNESBURG AND RETURN. OP.8246332. (2) MAYEKISO THOBILE JOHNSON JT ID NO 5803036218081. (3) DISTRICT: WYNBERG. POSTAL ADDRESS: 32368 KUPELA STREET, MAKHASA, KHAYELITSHA, 7784 C/O CODETA - KHAYELITSHA CODETA KUWAIT RANK; SOLOMON, TSHUKU AVE; TRUST FUND OFFICE, SITE C; KHAYELITSHA, 7784. (4) ADDITIONAL AUTHORITY, PERMIT NO. 1784243/1 FROM MAYEKISO THOBILE JOHNSON JT (15 X PASSENGERS, DISTRICT: WYNBERG). (5) 1 X 15 PASSENGERS. (6) THE CONVEYANCE OF TAXI PASSENGERS. (7) AUTHORITY: Permit No. 1784243/1 607 KHAYELITSHA - CAPE TOWN ------FROM TAXI RANK AT SITE C, KHAYELITSHA, RIGHT INTO HOZA STREET, LEFT INTO LANSDOWNE ROAD TOWARDS MEW WAY, LEFT AT TRAFFIC SIGNAL AT MEW WAY, LEFT ONTO N2, PROCEED ALONG N2 WHICH BECOMES SETTLERS WAY, ALONG SETTLERS WAY, INTO EASTERN BOULEVARD, LEFT INTO OSWALD PIROW STREET, RIGHT INTO TOP DECK CAPE TOWN RAILWAY STATION CAPE TOWN AND RETURN ALONG THE SAME ROUTE SUBJECT TO THE CONDITION THAT ON THE FORWARD JOURNEY NO PASSENGERS ARE PICKED-UP OR SET DOWN AFTER THE VEHICLE HAS LEFT KHAYELITSHA AND ONLY DROPPED-OFF AT TOP DECK CAPE TOWN RAILWAY STATION AND ON THE RETURN JOURNEY NO PASSENGERS BE PICKED-UP AFTER LEAVING TOP DECK CAPE TOWN RAILWAY STATION AND ONLYDROPPED-OFF AFTER REACHING. E79 KUWAIT - HARARE _____ FROM TAXI RANK IN SITE C KUWAIT, LEFT INTO SOLOMON TSHUKU STREET, LEFT TNTO MAPHONGWANA AVE, RIGHT INTO LANSDOWNE ROAD, INTO LUZUKO AND DRIFTSAND, TNTO OLD FAURE ROAD, BACK INTO LANSDOWNE ROAD, RIGHT INTO MEW WAY, LEFT INTO PAMA ROAD, RIGHT INTO KUSANA ROAD, RIGHT INTO MAKABENI ROAD, LEFT INTO SPINE ROAD, LEFT INTO NTLAZANE ROAD, RIGHT INTO STEVE BIKO ROAD, LEFT INTO BUKWAYO ROAD, RIGHT INTO NCUMO ROAD, RIGHT INTO FUNZA STREET, INTO KUYASA, INTO WALTER SISULU ROAD, INTO MAKAYA OSCAR MPETHA, INTO TAMBO ROAD, INTO BATANDWA NDONDO ROAD TO HARARE AND RETURN ALONG THE SAME ROUTE. E80 KUWAIT - MAKAYA _____ FROM TAXI RANK IN SITE C KUWAIT, LEFT INTO SOLOMON TSHUKU STREET, LEFT TNTO MAPHONGWANA AVE, RIGHT INTO LANSDOWNE ROAD, INTO LUZUKO AND DRIFTSAND, INTO OLD FAURE ROAD, BACK INTO LANSDOWNE ROAD, RIGHT INTO MEW WAY, LEFT INTO PAMA ROAD, RIGHT INTO KUSANA ROAD, RIGHT INTO MAKABENI ROAD, LEFT INTO SPINE ROAD, INTO LWANDLE DRIVE, INTO ALBERTINA SISULU, INTO MONGEZI ROAD, INTO LAWULO, RIGHT INTO LANSDOWNE ROAD, INTO TUTUAVE, RIGHT INTO LINDELA ROAD TO MAKAZA AND RETURN ALONG THE SAME ROUTE. E81 KUWAIT - MACASSAR FROM TAXI RANK IN SITE C KUWAIT, RIGHT INTO SOLOMON TSHUKU STREET, LEFT INTO LANSDOWNE ROAD, RIGHT INTOMEW WAY, LEFT INTO PAMA ROAD, LEFT INTO BONGA DRIVE (M45), INTO SULANI DRIVE, INTO NYATHI AVE, INTO LANSDOWNE ROAD, , RIGHT INTO FUKUTHA ROAD, INTO CEKECHA ROAD TO MACASSAR AND RETURN ALONG THE SAME ROUTE. LOCAL AUTHORITY REQUIREMENTS: THE AUTHORISED VEHICLE, WHILST IN A PUBLIC TRANSPORT FACILITY, INCLUDING Α HOLDING AREA THAT IS PROVIDED FOR IT BY THE CITY OF CAPE TOWN, IS OPERATED IN ACCORDANCE WITH ANY MANAGEMENT PROCEDURES, AND/OR REGULATIONS THAT THE CITY HAS PUT IN PLACE AT THAT FACILITY. THE LICENCE HOLDER REMAINING A REGISTERED MEMBER OF THE TAXI ASSOCIATION OF WHICH HE OR SHE WAS A MEMBER AT THE DATE OF THE APPLICATION FOR THIS LICENCE. IN THE EVENT OF THE APPLICANT LEAVING HIS/HER ASSOCIATION OF WHICH HE/SHE WAS A MEMBER AT THE TIME OF GRANTING OF THIS OPERATING LICENCE, THE APPLICANT SHALL FOREFEIT HIS/HER OPERATING LICENCE. ADDITIONAL AUTHORITY _____ L80 KHAYELITSHA - WILLOWVALE _____ FROM TAXI RANK AT THE TREK GARAGE IN LANSDOWNE ROAD KHAYELITSHA, LEFT INTO MEW WAY, LEFT ONTO R300, ONTO N1 ALONG N1 TO BEAUFORT WEST, INTO DONKIN STREET, RIGHT INTO VOORTREKKER STREET, INTO R61, ALONG R61 TO ABERDEEN, LEFT ONTO R57 TO GRAAFF REINET, THEN ALONG THE R61 TO QUEENSTOWN, COFIMVABA, TSOMO, NGQAMAKHWE, BUTTERWORTH, IDUTYWA STRAIGHT TO WILLOWVALE AND RETURN. 537 KHAYELITSHA - EAST LONDON FROM THE TREK GARAGE IN LANSDOWNE ROAD KHAYELITSHA, LEFT INTO MEW WAY, LEFT ONTO N2, LEFT ONTO R300, ONTO N1, ALONG N1 UNTIL BEAUFORT WEST, RIGHT TNTO R61, ALONG R61 TOWARDS GRAAFF REINETTE, TURN RIGHT TO PORT ELIZABETH, THROUGH JANSENVILLE, SOMERSET EAST, ADELAIDE, FORT BEAUFORT, MADALA, ALICE, KING WILLIAMS TOWN TO EAST LONDON AND RETURN ALONG THE SAME ROUTE. C38 KHAYELITSHA - QUEENSTOWN _____ FROM THE TAXI RANK AT THE TREK GARAGE IN LANSDOWNE ROAD KHAYELITSHA, LEFT INTO MEW WAY, LEFT ONTO R300, ONTO N1, ALONG N1 TO BEAUFORT WEST, INTO DONKIN STREET, RIGHT INTO VOORTREKKER STREET, INTO R61, ALONG R61 TO ABERDEEN, LEFT ONTO R57 TO GRAAFF REINET, THEN ALONG THE R61 TO QUEENSTOWN, RIGHT INTO ROBERTSON ROAD, RIGHT INTO CALDERWOOD STREET TO TAXI RANK IN CALDERWOOD STREET QUEENSTOWN AND RETURN ALONG THE SAME ROUTE. F55 KHAYELITSHA - KING WILLIAMSTOWN _____

FROM TAXI RANK AT THE TREK GARAGE IN KHAYELITSHA, INTO LANSDOWNE ROAD, LEFT INTO MEW WAY, RIGHT ONTO N2, ALONG N2 TO KING WILLIAMSTOWN AND RETURN ALONG THE SAME ROUTE. L79 KHAYELITSHA - LADY FRERE _____ FROM TAXI RANK AT THE TREK GARAGE IN LANSDOWNE ROAD KHAYELITSHA, LEFT INTO MEW WAY, LEFT ONTO R300, ONTO N1 ALONG N1 TO BEAUFORT WEST INTO DONKIN STREET, RIGHT INTO VOORTREKKER STREET, INTO R61, ALONG R61 TO ABERDEEN, LEFT ONTO R57 TO GRAAF REINET, THEN ALONG THE R61 TO QUEENSTOWN, STRAIGHT TO LADY FRERE AND RETURN THE SAME ROUTE. E9 KHAYELITSHA - EAST LONDON _____ FROM TAXI RANK AT THE TREK GARAGE IN KHAYELITSHA, INTO LANSDOWNE ROAD, LEFT INTO MEW WAY, RIGHT ONTO N2, ALONG N2 TO KING WILLIAMSTOWN, ALONG N2 TO THE AMALINDA OFF-RAMP IN EAST LONDON, PROCEED ALONG THE OFF-RAMP TO THE STOP STREET, TURN RIGHT INTO VOORTREKKER ROAD AND PROCEED ALONG VOORTREKKER ROAD WHICH BECOMES AMALINDA MAIN ROAD TO THE FRERE HOSPITAL, TURN RIGHT INTO LENNOX ROAD AND PROCEED TO THE 4 WAY STOP AT THE ORIENTAL PLAZA, PROCEED ALONG MILNER ROAD TO THE STOP STREET, TURN RIGHT INTO ST. JOHN'S ROAD TO THE ROBOT, THEN TURN LEFT INTO NORTH WEST EXPRESS WAY, PROCEED ALONG NORTH WEST EXPRESS WAY WHICH BECOMES BUFFALO STREET, TURN INTO EAST LONDON TAXI CITY RANK AND RETURN. E98 KHAYELITSHA - UMTATA FROM THE TAXI RANK AT THE TREK GARAGE IN LANSDOWNE ROAD KHAYELITSHA, LEFT INTO MEW WAY, LEFT ONTO R300, ONTO N1, ALONG N1 TO BEAUFORT WEST, INTO DONKIN STREET, RIGHT INTO VOORTREKKER STREET, INTO R61, ALONG R61 TO ABERDEEN, LEFT ONTO R57 TO GRAAFF REINET, THEN ALONG THE R61 TO QUEENSTOWN, RIGHT INTO ROBERTSON ROAD, RIGHT INTO CALDERWOOD STREET TO TAXI RANK IN CALDERWOOD STREET QUEENSTOWN, INTO R61 TO TAXI RANK IN UMTATA AND RETURN ALONG THE SAME ROUTE. 060 KHAYELITSHA - MDANTSANE FROM KHAYELITSHA LEFT INTO MEW WAY, LEFT ONTO R300, RIGHT ONTO N1 ALONG N1 TO BEAUFORT WEST RIGHT ONTO R61 TO ABERDEEN, RIGHT ONTO R63 TO KEISKAMMAHOEK, PROCEED ALONG R352 TO TANDALA, LEFT ONTO N2 TO KING WILLIAMS TOWN, RIGHT INTO WELLINGTON STREET TO TAXI RANK IN KING WILLIAMS TOWN, MDANTSANE AND RETURN THE SAME ROUTE. 061 KHAYELITSHA - MDANTSANE _____ FROM KHAYELITSHA LEFT INTO MEW WAY, RIGHT ONTO N2, PAST SOMERSET WEST, GRABOUW, CALEDON, SWELLENDAM, RIVERSDALE, GEORGE, KNYSNA, HUMANSDORP, PORT ELIZABETH, GRAHAMSTOWN TO FISH RIVER NEAR PEDDIE AND RAY TO KING WILLIAMS TOWN MDANTSANE AND RETURN THE SAME ROUTE. E97 KHAYELITSHA - MDANTSANE ------

FROM TAXI RANK AT THE TREK GARAGE IN KHAYELITSHA, INTO LANSDOWNE ROAD, LEFT INTO MEW WAY, RIGHT ONTO N2, ALONG N2 TO PORT ELIZABETH, INTO R72, ALONG R72 TO TAXI RANK IN MDANTSANE AND RETURN ALONG THE SAME ROUTE SUBJECT TO THE CONDITION THAT ON THE FORWARD JOURNEY NO PASSENGERS ARE PICKED -UP AFTER LEAVING KHAYELITSHA AND ON THE RETURN JOURNEY NO PASSENGERS ARE DROPPED-OFF BEFORE REACHING KHAYELITSHA. M51 KHAYELITSHA - MATATIELE _____ FROM TAXI RANK AT THE TREK GARAGE IN LANSDOWNE ROAD KHAYELITSHA, LEFT TNTO MEW-WAY, LEFT ONTO R300, ONTO N1 ALONG N1 TO BEAUFORT WEST, INTO DONKIN STREET, RIGHT INTO VOORTREKKER STREET, INTO R61 TO ABERDEEN, LEFT ONTO R57 TO GRAAF REINET, LEFT ONTO N10 TO MIDDELBURG, LEFT ONTO R58 TO STEYNSBURG, MOLTENO, DORDRECHT, ELLIOT, INDWE, MACLAER, MOUNT FLETCHER STRAIGHT TO MATATIELE AND RETURN THE SAME ROUTE. E20 KHAYELITSHA - TSOLO _____ FROM TAXI RANK AT THE TREK GARAGE KHAYELITSHA, INTO LANSDOWNE ROAD, LEFT INTO MEW WAY, LEFT ONTO N2, ALONG N2, LEFT ONTO R300 TOWARDS N1, ONTO N1, ALONG N1 TO RICHMOND, RIGHT ONTO R398, ALONG R398 TO MIDDELBURG, ONTO R56, ALONG R56 TO INDWE, RIGHT ONTO R396, ALONG R396 TO TAXI RANK AT TSOLO AND RETURN ALONG THE SAME ROUTE. F61 KHAYELITSHA - TELLE BRIDGE _____ FROM TAXI RANK AT TREK GARAGE IN LANSDOWNE ROAD KHAYELITSHA, LEFT INTO MEW WAY, LEFT ONTO N2, ALONG N2 TO R300, ONTO R300 TO N1, ONTO N1 TO COLESBERG, RIGHT ONTO R58 TO LADY GREY, RIGHT ONTO R393 TO STERKSPRUIT ONTO PALMIET ΑТ TELLE BRIDGE AND RETURN ALONG THE SAME ROUTE. KHAYELITSHA - EAST LONDON ------FROM KHAYELITSHA, LEFT ONTO R300, ONTO N1, ALONG N1, TO BEAUFORT WEST, RIGHT INTO R61 TOWARDS GRAAF REINET, PEASTON, THROUGH JANSENVILLE, SOMERSET, BISHO, MDANTSANE, EAST LONDON AND RETURN THE SAME ROUTE. KHAYELITSHA - JOHNANNESBURG _____ FROM KHAYELITSHA INTO MEW WAY, RIGHT INTO N2 LEFT TO R300 ONTO N1 ALONG Ν1 TO LAINGSBURG, BEAUFORT WEST STRAIGHT INTO N1, THREE SISTER, TURN LEFT N12 VICTORIA WEST BRITSTOWN, HOPE TOWN, BLOEMHOF, KIMBERLEY, WARRENTON, HOPSTAD, VENTERSDORP, POTCHEFSTROOM, JOHANNESBURG AND RETURN. OP.8246335. (2) MAYEKISO THOBILE JOHNSON JT ID NO 5803036218081. (3) DISTRICT: WYNBERG. POSTAL ADDRESS: 32368 KUPELA STREET, MAKHASA, KHAYELITSHA, 7784 C/O CODETA - KHAYELITSHA CODETA KUWAIT RANK; SOLOMON, TSHUKU AVE; TRUST FUND OFFICE, SITE C; KHAYELITSHA, 7784. (4) ADDITIONAL AUTHORITY, PERMIT NO. 1527708/5 FROM MAYEKISO THOBILE JOHNSON JT (14 X PASSENGERS, DISTRICT: WYNBERG). (5) 1 X 14 PASSENGERS. (6) THE CONVEYANCE OF TAXI PASSENGERS. (7) AUTHORITY: Permit No. 1527708/5 473 - KHAYELITSHA - SEA POINT

FROM TAXI RANK AT SITE C KHAYELITSHA, LEFT INTO LANSDOWNE ROAD TOWARDS MEW WAY, LEFT AT TRAFFIC SIGNAL AT MEW WAY, LEFT ONTO N2, PROCEED ALONG N2 WHICH BECOMES SETTLERS WAY, ALONG SETTLERS WAY, EASTERN BOULEVARD, INTO TABLE BAY BOULEVARD, RIGHT INTO WESTERN BOULEVARD, ALONG WESTERN BOULEVARD, LEFT INTO ASHSTEAD ROAD, RIGHT INTO MAIN ROAD TO REGENT STREET, RIGHT INTO QUEENS ROAD SEA POINT AND RETURN AS FOLLOWS: INTO REGENT STREET, INTO MAIN ROAD, ALONG MAIN ROAD WHICH BECOMES SOMERSET ROAD, LEFT INTO BUITENGRACHT STREET, RIGHT INTO HANS STRIJDOM AVE, LEFT INTO HEERENGRACHT, RIGHT INTO HERTZOG BOULEVARD, RIGHT INTO OSWALD PIROW STREET, RIGHT INTO TOP DECK CAPE TOWN RAILWAY STATION, LEFT INTO OSWALD PIROW STREET, RIGHT INTO EASTERN BOULEVARD, SETTLERS WAY, N2, MEW WAY, LANSDOWNE ROAD TO SITE C KHAYELITSHA SUBJECT TO THE CONDITION THAT PASSENGERS ARE NOT PICKED UP IN SEA POINT AND SUBJECT FURTHER TO THE CONDITION THAT PASSENGERS ARE ONLY PICKED UP AT TOP DECK CAPE TOWN RAILWAY STATION ON THE RETURN JOURNEY. 607 KHAYELITSHA - CAPE TOWN _____

FROM TAXI RANK AT SITE C, KHAYELITSHA, RIGHT INTO HOZA STREET, LEFT INTO LANSDOWNE ROAD TOWARDS MEW WAY, LEFT AT TRAFFIC SIGNAL AT MEW WAY, LEFT ONTO N2, PROCEED ALONG N2 WHICH BECOMES SETTLERS WAY, ALONG SETTLERS WAY, INTO EASTERN BOULEVARD, LEFT INTO OSWALD PIROW STREET, RIGHT INTO TOP DECK CAPE TOWN RAILWAY STATION CAPE TOWN AND RETURN ALONG THE SAME ROUTE.

D27 KHAYELITSHA - SEA POINT

FROM TAXI RANK AT SITE C KHAYELITSHA, LEFT INTO LANSDOWNE ROAD, LEFT INTO MEW WAY, LEFT ONTO N2, PROCEED ALONG N2 WHICH BECOMES SETTLERS WAY, ALONG SETTLERS WAY, INTO EASTERN BOULEVARD, INTO TABLE BAY BOULEVARD, INTO BUITENGRACHT STREET, RIGHT INTO SOMERSET ROAD, ALONG MAIN ROAD, INTO REGENT STREET SEA POINT AND RETURN AS FOLLOWS: INTO REGENT STREET, INTO MAIN ROAD, INTO SOMERSET ROAD, LEFT INTO BUITENGRACHT STREET, RIGHT INTO HANS STRIJDOM AVENUE, LEFT INTO HEERENGRACHT ROAD, RIGHT INTO HERTZOG BOULEVARD, RIGHT INTO OSWALD PIROW STREET, RIGHT INTO TOP DECK CAPE TOWN RAILWAY STATION CAPE TOWN, LEFT INTO OSWALD PIROW STREET, RIGHT INTO EASTERN BOULEVARD, INTO SETTLERS WAY, INTO MEW WAY, INTO LANSDOWNE ROAD TO TAXI RANK AT SITE C KHAYELITSHA SUBJECT TO THE FOLLOWING CONDITIONS: 1) THAT PASSENGERS ARE NOT PICKED UP IN SEA POINT, 2) SUBJECT TO THE CONDITION THAT PASSENGERS ARE ONLY PICKED UP AT TOP DECK CAPE TOWN RAILWAY STATION ON THE RETURN JOURNEY AND 3) SUBJECT TO THE CONDITION THAT NO PASSENGERS ARE SET DOWN OR PICKED-UP ON WESTERN BOULEVARD.

ADDITIONAL AUTHORITY

KHAYELITSHA LONG DISTANCE ROUTES

L80 KHAYELITSHA - WILLOWVALE

FROM TAXI RANK AT THE TREK GARAGE IN LANSDOWNE ROAD KHAYELITSHA, LEFT INTO MEW WAY, LEFT ONTO R300, ONTO N1 ALONG N1 TO BEAUFORT WEST, INTO DONKIN

STREET, RIGHT INTO VOORTREKKER STREET, INTO R61, ALONG R61 TO ABERDEEN, LEFT ONTO R57 TO GRAAFF REINET, THEN ALONG THE R61 TO QUEENSTOWN, COFIMVABA, TSOMO, NGQAMAKHWE, BUTTERWORTH, IDUTYWA STRAIGHT TO WILLOWVALE AND RETURN. 537 KHAYELITSHA - EAST LONDON _____ FROM THE TREK GARAGE IN LANSDOWNE ROAD KHAYELITSHA, LEFT INTO MEW WAY, LEFT ONTO N2, LEFT ONTO R300, ONTO N1, ALONG N1 UNTIL BEAUFORT WEST, RIGHT INTO R61, ALONG R61 TOWARDS GRAAFF REINETTE, TURN RIGHT TO PORT ELIZABETH, THROUGH JANSENVILLE, SOMERSET EAST, ADELAIDE, FORT BEAUFORT, MADALA, ALICE, KING WILLIAMS TOWN TO EAST LONDON AND RETURN ALONG THE SAME ROUTE. C38 KHAYELITSHA - QUEENSTOWN _____ FROM THE TAXI RANK AT THE TREK GARAGE IN LANSDOWNE ROAD KHAYELITSHA, LEFT INTO MEW WAY, LEFT ONTO R300, ONTO N1, ALONG N1 TO BEAUFORT WEST, INTO DONKIN STREET, RIGHT INTO VOORTREKKER STREET, INTO R61, ALONG R61 TO ABERDEEN, LEFT ONTO R57 TO GRAAFF REINET, THEN ALONG THE R61 TO QUEENSTOWN, RIGHT INTO ROBERTSON ROAD, RIGHT INTO CALDERWOOD STREET TO TAXI RANK IN CALDERWOOD STREET QUEENSTOWN AND RETURN ALONG THE SAME ROUTE. F55 KHAYELITSHA - KING WILLIAMSTOWN -------FROM TAXI RANK AT THE TREK GARAGE IN KHAYELITSHA, INTO LANSDOWNE ROAD, LEFT INTO MEW WAY, RIGHT ONTO N2, ALONG N2 TO KING WILLIAMSTOWN AND RETURN ALONG THE SAME ROUTE. L79 KHAYELITSHA - LADY FRERE ------FROM TAXI RANK AT THE TREK GARAGE IN LANSDOWNE ROAD KHAYELITSHA, LEFT INTO MEW WAY, LEFT ONTO R300, ONTO N1 ALONG N1 TO BEAUFORT WEST INTO DONKIN STREET, RIGHT INTO VOORTREKKER STREET, INTO R61, ALONG R61 TO ABERDEEN, LEFT ONTO R57 TO GRAAF REINET, THEN ALONG THE R61 TO QUEENSTOWN, STRAIGHT TO LADY FRERE AND RETURN THE SAME ROUTE. E9 KHAYELITSHA - EAST LONDON _____ FROM TAXI RANK AT THE TREK GARAGE IN KHAYELITSHA, INTO LANSDOWNE ROAD, LEFT INTO MEW WAY, RIGHT ONTO N2, ALONG N2 TO KING WILLIAMSTOWN, ALONG N2 TO THE AMALINDA OFF-RAMP IN EAST LONDON, PROCEED ALONG THE OFF-RAMP TO THE STOP STREET, TURN RIGHT INTO VOORTREKKER ROAD AND PROCEED ALONG VOORTREKKER ROAD WHICH BECOMES AMALINDA MAIN ROAD TO THE FRERE HOSPITAL, TURN RIGHT INTO LENNOX ROAD AND PROCEED TO THE 4 WAY STOP AT THE ORIENTAL PLAZA, PROCEED ALONG MILNER ROAD TO THE STOP STREET, TURN RIGHT INTO ST. JOHN'S ROAD TO THE ROBOT, THEN TURN LEFT INTO NORT WEST EXPRESS WAY, PROCEED ALONG NORTH WEST EXPRESS WAY WHICH BECOMES BUFFALO STREET, TURN INTO EAST LONDON TAXI CITY RANK AND RETURN. E98 KHAYELITSHA - UMTATA

FROM THE TAXI RANK AT THE TREK GARAGE IN LANSDOWNE ROAD KHAYELITSHA, LEFT INTO MEW WAY, LEFT ONTO R300, ONTO N1, ALONG N1 TO BEAUFORT WEST, INTO

DONKIN STREET, RIGHT INTO VOORTREKKER STREET, INTO R61, ALONG R61 TO ABERDEEN, LEFT ONTO R57 TO GRAAFF REINET, THEN ALONG THE R61 TO QUEENSTOWN, RIGHT INTO ROBERTSON ROAD, RIGHT INTO CALDERWOOD STREET TO TAXI RANK IN CALDERWOOD STREET QUEENSTOWN, INTO R61 TO TAXI RANK IN UMTATA AND RETURN ALONG THE SAME ROUTE. 060 KHAYELITSHA - MDANTSANE ------FROM KHAYELITSHA LEFT INTO MEW WAY, LEFT ONTO R300, RIGHT ONTO N1 ALONG Ν1 TO BEAUFORT WEST RIGHT ONTO R61 TO ABERDEEN, RIGHT ONTO R63 TO KEISKAMMAHOEK, PROCEED ALONG R352 TO TANDALA, LEFT ONTO N2 TO KING WILLIAMS TOWN, RIGHT INTO WELLINGTON STREET TO TAXI RANK IN KING WILLIAMS TOWN, MDANTSANE AND RETURN THE SAME ROUTE. 061 KHAYELITSHA - MDANTSANE _____ FROM KHAYELITSHA LEFT INTO MEW WAY, RIGHT ONTO N2, PAST SOMERSET WEST, GRABOUW, CALEDON, SWELLENDAM, RIVERSDALE, GEORGE, KNYSNA, HUMANSDORP, PORT ELIZABETH, GRAHAMSTOWN TO FISH RIVER NEAR PEDDIE AND RAY TO KING WILLIAMS TOWN MDANTSANE AND RETURN THE SAME ROUTE. E97 KHAYELITSHA - MDANTSANE _____ FROM TAXI RANK AT THE TREK GARAGE IN KHAYELITSHA, INTO LANSDOWNE ROAD, LEFT INTO MEW WAY, RIGHT ONTO N2, ALONG N2 TO PORT ELIZABETH, INTO R72, ALONG R72 TO TAXI RANK IN MDANTSANE AND RETURN ALONG THE SAME ROUTE SUBJECT TO THE CONDITION THAT ON THE FORWARD JOURNEY NO PASSENGERS ARE PICKED -UP AFTER LEAVING KHAYELITSHA AND ON THE RETURN JOURNEY NO PASSENGERS ARE DROPPED-OFF BEFORE REACHING KHAYELITSHA. M51 KHAYELITSHA - MATATIELE ------FROM TAXI RANK AT THE TREK GARAGE IN LANSDOWNE ROAD KHAYELITSHA, LEFT INTO MEW-WAY, LEFT ONTO R300, ONTO N1 ALONG N1 TO BEAUFORT WEST, INTO DONKIN STREET, RIGHT INTO VOORTREKKER STREET, INTO R61 TO ABERDEEN, LEFT ONTO R57 TO GRAAF REINET, LEFT ONTO N10 TO MIDDELBURG, LEFT ONTO R58 TO STEYNSBURG, MOLTENO, DORDRECHT, ELLIOT, INDWE, MACLAER, MOUNT FLETCHER STRAIGHT TO MATATIELE AND RETURN THE SAME ROUTE. E20 KHAYELITSHA - TSOLO _____ FROM TAXI RANK AT THE TREK GARAGE KHAYELITSHA, INTO LANSDOWNE ROAD, LEFT INTO MEW WAY, LEFT ONTO N2, ALONG N2, LEFT ONTO R300 TOWARDS N1, ONTO N1, ALONG N1 TO RICHMOND, RIGHT ONTO R398, ALONG R398 TO MIDDELBURG, ONTO R56, ALONG R56 TO INDWE, RIGHT ONTO R396, ALONG R396 TO TAXI RANK AT TSOLO AND RETURN ALONG THE SAME ROUTE. F61 KHAYELITSHA - TELLE BRIDGE _____ FROM TAXI RANK AT TREK GARAGE IN LANSDOWNE ROAD KHAYELITSHA, LEFT INTO MEW WAY, LEFT ONTO N2, ALONG N2 TO R300, ONTO R300 TO N1, ONTO N1 TO COLESBERG, RIGHT ONTO R58 TO LADY GREY, RIGHT ONTO R393 TO STERKSPRUIT ONTO PALMIET ΑT

TELLE BRIDGE AND RETURN ALONG THE SAME ROUTE. KHAYELITSHA - EAST LONDON _____ FROM KHAYELITSHA, LEFT ONTO R300, ONTO N1, ALONG N1, TO BEAUFORT WEST, RIGHT INTO R61 TOWARDS GRAAF REINET, PEASTON, THROUGH JANSENVILLE, SOMERSET, BISHO, MDANTSANE, EAST LONDON AND RETURN THE SAME ROUTE. KHAYELITSHA - JOHNANNESBURG _____ FROM KHAYELITSHA INTO MEW WAY, RIGHT INTO N2 LEFT TO R300 ONTO N1 ALONG Ν1 TO LAINGSBURG, BEAUFORT WEST STRAIGHT INTO N1, THREE SISTER, TURN LEFT N12 VICTORIA WEST BRITSTOWN, HOPE TOWN, BLOEMHOF, KIMBERLEY, WARRENTON, HOPSTAD, VENTERSDORP, POTCHEFSTROOM, JOHANNESBURG AND RETURN. 8246336. (2) KAWA WALTER MONA WM ID NO 3506015286084. (3) DISTRICT: WYNBERG. POSTAL ADDRESS: 20 SOUTHERN CROSS, IKHWEZI PARK, KHAYELITSHA, 7784 C/O CODETA - KHAYELITSHA CODETA KUWAIT RANK; SOLOMON, TSHUKU AVE; TRUST FUND OFFICE, SITE C; KHAYELITSHA, 7784. (4) ADDITIONAL AUTHORITY, PERMIT NO. 1506548/9 FROM KAWA WALTER MONA WM (15 X PASSENGERS, DISTRICT: WYNBERG). (5) 1 X 15 PASSENGERS. (6) THE CONVEYANCE OF TAXI PASSENGERS. (7) AUTHORITY: Permit No. 1506548/9 D27 KHAYELITSHA - SEA POINT _____ FROM TAXI RANK AT SITE C KHAYELITSHA, LEFT INTO LANSDOWNE ROAD, LEFT INTO MEW WAY, LEFT ONTO N2, PROCEED ALONG N2 WHICH BECOMES SETTLERS WAY, ALONG SETTLERS WAY, INTO EASTERN BOULEVARD, INTO TABLE BAY BOULEVARD, INTO BUITENGRACHT STREET, RIGHT INTO SOMERSET ROAD, ALONG MAIN ROAD, INTO REGENT STREET SEA POINT AND RETURN AS FOLLOWS: INTO REGENT STREET, INTO MAIN ROAD, INTO SOMERSET ROAD, LEFT INTO BUITENGRACHT STREET, RIGHT INTO HANS STRIJDOM AVE, LEFT INTO HEERENGRACHT ROAD, RIGHT INTO HERTZOG BOULEVARD, RIGHT INTO OSWALD PIROW STREET, RIGHT INTO TOP DECK CAPE TOWN RAILWAY STATION CAPE TOWN, LEFT INTO OSWALD PIROW STREET, RIGHT INTO EASTERN BOULEVARD, INTO SETTLERS WAY, INTO MEW WAY, INTO LANSDOWNE ROAD TO TAXI RANK AT SITE C KHAYELITSHA SUBJECT TO THE FOLLOWING CONDITION: 1) THAT PASSENGERS ARE NOT PICKED UP IN SEA POINT, 2) SUBJECT TO THE CONDITION THAT PASSENGERS ARE ONLY PICKED UP AT TOP DECK CAPE TOWN RAILWAY STATION ON THE RETURN JOURNEY AND 3) SUBJECT TO THE CONDITION THAT NO PASSENGERS ARE SET DOWN OR PICKED-UP ON WESTERN BOULEVARD. 607 KHAYELITSHA - CAPE TOWN -------FROM TAXI RANK AT SITE C, KHAYELITSHA, RIGHT INTO HOZA STREET, LEFT INTO LANSDOWNE ROAD TOWARDS MEW WAY, LEFT AT TRAFFIC SIGNAL AT MEW WAY, LEFT ONTO N2, PROCEED ALONG N2 WHICH BECOMES SETTLERS WAY, ALONG SETTLERS WAY, INTO EASTERN BOULEVARD, LEFT INTO OSWALD PIROW STREET, RIGHT INTO TOP DECK CAPE TOWN RAILWAY STATION CAPE TOWN AND RETURN ALONG THE SAME ROUTE SUBJECT TO THE CONDITION THAT ON THE FORWARD JOURNEY NO PASSENGERS ARE PICKED-UP

OR

SET DOWN AFTER THE VEHICLE HAS LEFT KHAYELITSHA AND ONLY DROPPED-OFF AT TOP DECK CAPE TOWN RAILWAY STATION AND ON THE RETURN JOURNEY NO PASSENGERS BE PICKED-UP AFTER LEAVING TOP DECK CAPE TOWN RAILWAY STATION AND ONLY DROPPED-OFF AFTER REACHING KHAYELITSHA. 536 KHAYELITSHA - UMTATA _____ FROM THE TREK GARAGE IN LANSDOWNE ROAD KHAYELITSHA, LEFT INTO MEW WAY, LEFT ONTO N2, LEFT ONTO R300, ONTO N1, ALONG N1 UNTIL BEAUFORT WEST, RIGHT INTO R61, ALONG R61 UNTIL UMTATA, R61 BECOMES MAIN ROAD UMTATA TO TAXI RANK IN MAIN ROAD UMTATA AND RETURN ALONG THE SAME ROUTE. E79 KUWAIT - HARARE _____ FROM TAXI RANK IN SITE C KUWAIT, LEFT INTO SOLOMON TSHUKU STREET, LEFT TNTO MAPHONGWANA AVE, RIGHT INTO LANSDOWNE ROAD, INTO LUZUKO AND DRIFTSAND, INTO OLD FAURE ROAD, BACK INTO LANSDOWNE ROAD, RIGHT INTO MEW WAY, LEFT INTO PAMA ROAD, RIGHT INTO KUSANA ROAD, RIGHT INTO MAKABENI ROAD, LEFT INTO SPINE ROAD, LEFT INTO NTLAZANE ROAD, RIGHT INTO STEVE BIKO ROAD, LEFT INTO BUKWAYO ROAD, RIGHT INTO NCUMO ROAD, RIGHT INTO FUNZA STREET, INTO KUYASA. INTO WALTER SISULU ROAD, INTO MAKAYA OSCAR MPETHA, INTO TAMBO ROAD, INTO BATANDWA NDONDO ROAD TO HARARE AND RETURN ALONG THE SAME ROUTE. E80 KUWAIT - MAKAZA _____ FROM TAXI RANK IN SITE C KUWAIT, LEFT INTO SOLOMON TSHUKU STREET, LEFT INTO MAPHONGWANA AVE, RIGHT INTO LANSDOWNE ROAD, INTO LUZUKO AND DRIFTSAND, INTO OLD FAURE ROAD, BACK INTO LANSDOWNE ROAD, RIGHT INTO MEW WAY, LEFT INTO PAMA ROAD, RIGHT INTO KUSANA ROAD, RIGHT INTO MAKABENI ROAD, LEFT INTO SPINE ROAD, INTO LWANDLE DRIVE, INTO ALBERTINA SISULU, INTO MONGEZI ROAD, INTO LAWULO, RIGHT INTO LANSDOWNE ROAD, INTO TUTUAVE, RIGHT INTO LINDELA ROAD TO MAKAZA AND RETURN ALONG THE SAME ROUTE. E81 KUWAIT - MACASSAR _____ FROM TAXI RANK IN SITE C KUWAIT, RIGHT INTO SOLOMON TSHUKU STREET, LEFT INTO LANSDOWNE ROAD, RIGHT INTO MEW WAY, LEFT INTO PAMA ROAD, LEFT INTO BONGA DRIVE (M45), INTO SULANI DRIVE, INTO NYATHI AVE, INTO LANSDOWNE ROAD, RIGHT INTO FUKUTHA ROAD, INTO CEKECHA ROAD TO MACASSAR AND RETURN ALONG THE SAME ROUTE. ADDITIONAL AUTHORITY _____ KHAYELITSHA LONG DISTANCE ROUTES ______ L80 KHAYELITSHA - WILLOWVALE _____ FROM TAXI RANK AT THE TREK GARAGE IN LANSDOWNE ROAD KHAYELITSHA, LEFT INTO MEW WAY, LEFT ONTO R300, ONTO N1 ALONG N1 TO BEAUFORT WEST, INTO DONKIN STREET, RIGHT INTO VOORTREKKER STREET, INTO R61, ALONG R61 TO ABERDEEN,

LEFT ONTO R57 TO GRAAFF REINET, THEN ALONG THE R61 TO QUEENSTOWN,

COFIMVABA, TSOMO, NGQAMAKHWE, BUTTERWORTH, IDUTYWA STRAIGHT TO WILLOWVALE AND RETURN. 537 KHAYELITSHA - EAST LONDON FROM THE TREK GARAGE IN LANSDOWNE ROAD KHAYELITSHA, LEFT INTO MEW WAY, LEFT ONTO N2, LEFT ONTO R300, ONTO N1, ALONG N1 UNTIL BEAUFORT WEST, RIGHT INTO R61, ALONG R61 TOWARDS GRAAFF REINETTE, TURN RIGHT TO PORT ELIZABETH, THROUGH JANSENVILLE, SOMERSET EAST, ADELAIDE, FORT BEAUFORT, MADALA, ALICE. KING WILLIAMS TOWN TO EAST LONDON AND RETURN ALONG THE SAME ROUTE. C38 KHAYELITSHA - QUEENSTOWN FROM THE TAXI RANK AT THE TREK GARAGE IN LANSDOWNE ROAD KHAYELITSHA, LEFT INTO MEW WAY, LEFT ONTO R300, ONTO N1, ALONG N1 TO BEAUFORT WEST, INTO DONKIN STREET, RIGHT INTO VOORTREKKER STREET, INTO R61, ALONG R61 TO ABERDEEN, LEFT ONTO R57 TO GRAAFF REINET, THEN ALONG THE R61 TO QUEENSTOWN, RIGHT INTO ROBERTSON ROAD, RIGHT INTO CALDERWOOD STREET TO TAXI RANK IN CALDERWOOD STREET QUEENSTOWN AND RETURN ALONG THE SAME ROUTE. F55 KHAYELITSHA - KING WILLIAMSTOWN ------FROM TAXI RANK AT THE TREK GARAGE IN KHAYELITSHA, INTO LANSDOWNE ROAD, LEFT INTO MEW WAY, RIGHT ONTO N2, ALONG N2 TO KING WILLIAMSTOWN AND RETURN ALONG THE SAME ROUTE. L79 KHAYELITSHA - LADY FRERE _____ FROM TAXI RANK AT THE TREK GARAGE IN LANSDOWNE ROAD KHAYELITSHA, LEFT INTO MEW WAY, LEFT ONTO R300, ONTO N1 ALONG N1 TO BEAUFORT WEST INTO DONKIN STREET, RIGHT INTO VOORTREKKER STREET, INTO R61, ALONG R61 TO ABERDEEN, LEFT ONTO R57 TO GRAAF REINET, THEN ALONG THE R61 TO QUEENSTOWN, STRAIGHT TO LADY FRERE AND RETURN THE SAME ROUTE. E9 KHAYELITSHA - EAST LONDON _____ FROM TAXI RANK AT THE TREK GARAGE IN KHAYELITSHA, INTO LANSDOWNE ROAD, LEFT INTO MEW WAY, RIGHT ONTO N2, ALONG N2 TO KING WILLIAMSTOWN, ALONG N2 TO THE AMALINDA OFF-RAMP IN EAST LONDON, PROCEED ALONG THE OFF-RAMP TO THE STOP STREET, TURN RIGHT INTO VOORTREKKER ROAD AND PROCEED ALONG VOORTREKKER ROAD WHICH BECOMES AMALINDA MAIN ROAD TO THE FRERE HOSPITAL, TURN RIGHT INTO LENNOX ROAD AND PROCEED TO THE 4 WAY STOP AT THE ORIENTAL PLAZA, PROCEED ALONG MILNER ROAD TO THE STOP STREET, TURN RIGHT INTO ST. JOHN'S ROAD TO THE ROBOT, THEN TURN LEFT INTO NORT WEST EXPRESS WAY, PROCEED ALONG NORTH WEST EXPRESS WAY WHICH BECOMES BUFFALO STREET, TURN INTO EAST LONDON TAXI CITY RANK AND RETURN. E98 KHAYELITSHA - UMTATA _____

FROM THE TAXI RANK AT THE TREK GARAGE IN LANSDOWNE ROAD KHAYELITSHA, LEFT INTO MEW WAY, LEFT ONTO R300, ONTO N1, ALONG N1 TO BEAUFORT WEST, INTO DONKIN STREET, RIGHT INTO VOORTREKKER STREET, INTO R61, ALONG R61 TO

ABERDEEN, LEFT ONTO R57 TO GRAAFF REINET, THEN ALONG THE R61 TO QUEENSTOWN, RIGHT INTO ROBERTSON ROAD, RIGHT INTO CALDERWOOD STREET TO TAXI RANK IN CALDERWOOD STREET QUEENSTOWN, INTO R61 TO TAXI RANK IN UMTATA AND RETURN ALONG THE SAME ROUTE. 060 KHAYELITSHA - MDANTSANE _____ FROM KHAYELITSHA LEFT INTO MEW WAY, LEFT ONTO R300, RIGHT ONTO N1 ALONG Ν1 TO BEAUFORT WEST RIGHT ONTO R61 TO ABERDEEN, RIGHT ONTO R63 TO KEISKAMMAHOEK, PROCEED ALONG R352 TO TANDALA, LEFT ONTO N2 TO KING WILLIAMS TOWN, RIGHT INTO WELLINGTON STREET TO TAXI RANK IN KING WILLIAMS TOWN, MDANTSANE AND RETURN THE SAME ROUTE. 061 KHAYELITSHA - MDANTSANE ------FROM KHAYELITSHA LEFT INTO MEW WAY, RIGHT ONTO N2, PAST SOMERSET WEST, GRABOUW, CALEDON, SWELLENDAM, RIVERSDALE, GEORGE, KNYSNA, HUMANSDORP, PORT ELIZABETH, GRAHAMSTOWN TO FISH RIVER NEAR PEDDIE AND RAY TO KING WILLIAMS TOWN MDANTSANE AND RETURN THE SAME ROUTE. E97 KHAYELITSHA - MDANTSANE _____ FROM TAXI RANK AT THE TREK GARAGE IN KHAYELITSHA, INTO LANSDOWNE ROAD, LEFT INTO MEW WAY, RIGHT ONTO N2, ALONG N2 TO PORT ELIZABETH, INTO R72, ALONG R72 TO TAXI RANK IN MDANTSANE AND RETURN ALONG THE SAME ROUTE SUBJECT TO THE CONDITION THAT ON THE FORWARD JOURNEY NO PASSENGERS ARE PICKED -UP AFTER LEAVING KHAYELITSHA AND ON THE RETURN JOURNEY NO PASSENGERS ARE DROPPED-OFF BEFORE REACHING KHAYELITSHA. M51 KHAYELITSHA - MATATIELE FROM TAXI RANK AT THE TREK GARAGE IN LANSDOWNE ROAD KHAYELITSHA, LEFT INTO MEW-WAY, LEFT ONTO R300, ONTO N1 ALONG N1 TO BEAUFORT WEST, INTO DONKIN STREET, RIGHT INTO VOORTREKKER STREET, INTO R61 TO ABERDEEN, LEFT ONTO R57 TO GRAAF REINET, LEFT ONTO N10 TO MIDDELBURG, LEFT ONTO R58 TO STEYNSBURG, MOLTENO, DORDRECHT, ELLIOT, INDWE, MACLAER, MOUNT FLETCHER STRAIGHT TO MATATIELE AND RETURN THE SAME ROUTE. E20 KHAYELITSHA - TSOLO _____ FROM TAXI RANK AT THE TREK GARAGE KHAYELITSHA, INTO LANSDOWNE ROAD, LEFT INTO MEW WAY, LEFT ONTO N2, ALONG N2, LEFT ONTO R300 TOWARDS N1, ONTO N1, ALONG N1 TO RICHMOND, RIGHT ONTO R398, ALONG R398 TO MIDDELBURG, ONTO R56, ALONG R56 TO INDWE, RIGHT ONTO R396, ALONG R396 TO TAXI RANK AT TSOLO AND RETURN ALONG THE SAME ROUTE. F61 KHAYELITSHA - TELLE BRIDGE _____ FROM TAXI RANK AT TREK GARAGE IN LANSDOWNE ROAD KHAYELITSHA, LEFT INTO MEW WAY, LEFT ONTO N2, ALONG N2 TO R300, ONTO R300 TO N1, ONTO N1 TO COLESBERG, RIGHT ONTO R58 TO LADY GREY, RIGHT ONTO R393 TO STERKSPRUIT ONTO PALMIET AT TELLE BRIDGE AND RETURN ALONG THE SAME ROUTE.

KHAYELITSHA - EAST LONDON

FROM KHAYELITSHA, LEFT ONTO R300, ONTO N1, ALONG N1, TO BEAUFORT WEST, RIGHT INTO R61 TOWARDS GRAAF REINET, PEASTON, THROUGH JANSENVILLE, SOMERSET, BISHO, MDANTSANE, EAST LONDON AND RETURN THE SAME ROUTE. KHAYELITSHA - JOHNANNESBURG

FROM KHAYELITSHA INTO MEW WAY, RIGHT INTO N2 LEFT TO R300 ONTO N1 ALONG N1

TO LAINGSBURG, BEAUFORT WEST STRAIGHT INTO N1, THREE SISTER, TURN LEFT N12

VICTORIA WEST BRITSTOWN, HOPE TOWN, BLOEMHOF, KIMBERLEY, WARRENTON, HOPSTAD, VENTERSDORP, POTCHEFSTROOM, JOHANNESBURG AND RETURN.

OP.8246338. (2) KAWA WALTER MONA WM ID NO 3506015286084. (3) DISTRICT: WYNBERG. POSTAL ADDRESS: 20 SOUTHERN CROSS, IKHWEZI PARK, KHAYELITSHA, 7784 C/O CODETA - KHAYELITSHA CODETA KUWAIT RANK; SOLOMON, TSHUKU AVE; TRUST FUND OFFICE, SITE C; KHAYELITSHA, 7784. (4) ADDITIONAL AUTHORITY, PERMIT NO. 1506485/11 FROM KAWA WALTER MONA WM (15 X PASSENGERS, DISTRICT: WYNBERG). (5) 1 X 15 PASSENGERS. (6) THE CONVEYANCE OF TAXI PASSENGERS. (7) AUTHORITY:

Permit No. 1506485/11 D27 KHAYELITSHA - SEA POINT

FROM TAXI RANK AT SITE C KHAYELITSHA, LEFT INTO LANSDOWNE ROAD, LEFT AT MEW WAY, LEFT ONTO N2, PROCEED ALONG N2 WHICH BECOMES SETTLERS WAY, ALONG SETTLERS WAY, INTO EASTERN BOULEVARD, INTO TABLE BAY BOULEVARD, INTO BUITENGRACHT STREET, RIGHT INTO SOMERSET ROAD, ALONG MAIN ROAD, INTO REGENT STREET SEA POINT AND RETURN AS FOLLOWS: INTO REGENT STREET, INTO MAIN ROAD, INTO SOMERSET ROAD, LEFT INTO BUITENGRACHT STREET, RIGHT INTO HANS STRIJDOM AVENUE, LEFT INTO HEERENGRACHT ROAD, RIGHT INTO HERTZOG BOULEVARD, RIGHT INTO OSWALD PIROW STREET, RIGHT INTO TOP DECK CAPE TOWN RAILWAY STATION CAPE TOWN, LEFT INTO OSWALD PIROW STREET, RIGHT INTO EASTERN BOULEVARD, INTO SETTLERS WAY, INTO MEW WAY, INTO LANSDOWNE ROAD TO TAXI RANK AT SITE C KHAYELITSHA SUBJECT TO THE FOLLOWING CONDITION: 1) THAT PASSENGERS ARE NOT PICKED UP IN SEA POINT, 2) SUBJECT TO THE CONDITION THAT PASSENGERS ARE ONLY PICKED UP AT TOP DECK CAPE TOWN RAILWAY STATION ON THE RETURN JOURNEY AND 3) SUBJECT TO THE CONDITION THAT NO PASSENGERS ARE SET DOWN OR PICKED-UP ON WESTERN BOULEVARD. 607 KHAYELITSHA - CAPE TOWN

----- CAPE IOWN

FROM TAXI RANK AT SITE C, KHAYELITSHA, RIGHT INTO HOZA STREET, LEFT INTO LANSDOWNE ROAD TOWARDS MEW WAY, LEFT AT TRAFFIC SIGNAL AT MEW WAY, LEFT ONTO N2, PROCEED ALONG N2, PROCEED ALONG N2 WHICH BECOMES SETTLERS WAY, ALONG SETTLERS WAY, INTO EASTERN BOULEVARD, LEFT INTO OSWALD PIROW STREET, RIGHT INTO TOP DECK CAPE TOWN RAILWAY STATION CAPE TOWN AND RETURN ALONG THE SAME ROUTE SUBJECT TO THE CONDITION THAT ON THE FORWARD JOURNEY NO PASSENGERS ARE PICKED-UP OR SET DOWN AFTER THE VEHICLE HAS LEFT KHAYELITSHA AND ONLY DROPPED-OFF AT TOP DECK CAPE TOWN RAILWAY STATION AND ON THE RETURN JOURNEY NO PASSENGERS BE PICKED-UP AFTER LEAVING TOP DECK

CAPE TOWN RAILWAY STATION AND ONLY DROPPED-OFF AFTER REACHING KHAYELTTSHA. 536 KHAYELITSHA - UMTATA _____ FROM THE TREK GARAGE IN LANSDOWNE ROAD KHAYELITSHA, LEFT INTO MEW WAY, LEFT ONTO N2, LEFT ONTO R300, ONTO N1, ALONG N1 UNTIL BEAUFORT WEST, RIGHT INTO R61, ALONG R61 UNTIL UMTATA R61 BECOMES MAIN ROAD, UMTATA TO TAXI RANK IN MAIN ROAD UMTATA AND RETURN ALONG THE SAME ROUTE. E79 KUWAIT - HARARE _____ FROM TAXI RANK IN SITE C KUWAIT, LEFT INTO SOLOMON TSHUKU STREET, LEFT INTO MAPHONGWANA AVENUE, RIGHT INTO LANSDOWNE ROAD, INTO LUZUKI AND DRIFTSAND, INTO OLD FAURE ROAD, BACK INTO LANSDOWNE ROAD, RIGHT INTO MEW WAY, LEFT INTO PAMA ROAD, RIGHT INTO KUSANA ROAD, RIGHT INTO MAKABENI ROAD, LEFT TNTO SPINE ROAD, LEFT INTO NTLAZANE ROAD, RIGHT INTO STEVE BIKO ROAD, LEFT INTO BUKWAYO ROAD, RIGHT INTO NCUMO ROAD, RIGHT INTO FUNZA STREET, INTO KUYASA, INTO WALTER SISULU ROAD, INTO MAKAYA OSCAR MPETHA, INTO TAMBO ROAD, INTO BATANDWA NDONDO ROAD TO GARARE AND RETURN ALONG THE SAME ROUTE. E80 KUWAIT - MAKAZA _____ FROM TAXI RANK IN SITE C KUWAIT, LEFT INTO SOLOMON TSHUKU STREET, LEFT TNTO MAPHONGWANA AVENUE, RIGHT INTO LANSDOWNE ROAD, INTO LUZUKO AND DRIFTSAND, INTO OLD FAURE ROAD, BACK INTO LANSDOWNE ROAD, RIGHT INTO MEW WAY, LEFT INTO PAMA ROAD, RIGHT INTO KUSANA ROAD, RIGHT INTO MAKABENI ROAD, LEFT TNTO SPINE ROAD, INTO LWANDLE DRIVE, INTO ALBERTINIA SISULU, INTO MONGEZI ROAD, INTO LAWULO, RIGHT INTO LANSDOWNE ROAD, INTO TUTU AVENUE, RIGHT INTO LINDELA ROAD TO MAKAZA AND RETURN ALONG THE SAME ROUTE. E81 KUWAIT - MACASSAR _____ FROM TAXI RANK IN SITE C KUWAIT, RIGHT INTO SOLOMON TSHUKU STREET, LEFT INTO LANSDOWNE ROAD, RIGHT INTO MEW WAY, LEFT INTO PAMA ROAD, LEFT INTO BONGA DRIVE (M45), INTO SULANI DRIVE, INTO NYATHI AVENUE, INTO LANSDOWNE ROAD, RIGHT INTO FUKUTHA ROAD, INTO CEKECHA ROAD TO MACASSAR AND RETURN ALONG THE SAME ROUTE. 473 KHAYELITSHA - SEA POINT -------FROM TAXI RANK AT SITE C KHAYELITSHA, LEFT INTO LANSDOWNE ROAD TOWARDS MEW WAY, LEFT AT TRAFFIC SIGNAL AT MEW WAY, LEFT ONTO N2, PROCEED ALONG N2 WHICH BECOMES SETTLERS WAY, ALONG SETTLERS WAY, EASTERN BOULEVARD, INTO TABLE BAY BOULEVARD, RIGHT INTO WESTERN BOULEVARD, ALONG WESTERN BOULEVARD, LEFT INTO ASHSTEAD ROAD, RIGHT INTO MAIN ROAD TO REGENT STREET, RIGHT TNTO QUEENS ROAD SEA POINT AND RETURN AS FOLLOWS: INTO REGENT STREET, INTO MATN ROAD, ALONG MAIN ROAD WHICH BECOMES SOMERSET ROAD, LEFT INTO BUITENGRACHT STREET, RIGHT INTO HANS STRIJDOM AVE, LEFT INTO HEERENGRACHT, RIGHT INTO HERTZOG BOULEVARD, RIGHT INTO OSWALD PIROW STREET, RIGHT INTO TOP DECK CAPE

TOWN RAILWAY STATION, LEFT INTO OSWALD PIROW STREET, RIGHT INTO EASTERN BOULEVARD, SETTLERS WAY, N2, MEW WAY, LANSDOWNE ROAD TO SITE C KHAYELITSHA.SUBJECT ТΟ THE FOLLOWING CONDITION: 1) THAT PASSENGERS ARE NOT PICKED UP IN SEA POINT. 2) SUBJECT TO THE CONDITION THAT PASSENGERS ARE ONLY PICKED UP AT TOP DECK CAPE TOWN RAILWAY STATION ON THE RETURN JOURNEY AND 3) SUBJECT TO THE CONDITION THAT NO PASSENGERS ARE SET DOWN OR PICKED-UP ON WESTERN BOULEVARD. E98 KHAYELITSHA - UMTATA _____ FROM THE TAXI RANK AT THE TREK GARAGE IN LANSDOWNE ROAD KHAYELITSHA, LEFT INTO MEW WAY, LEFT ONTO R300, ONTO N1, ALONG N1 TO BEAUFORT WEST, INTO DONKIN STREET, RIGHT INTO VOORTREKKER STREET, INTO R61, ALONG R61 TO ABERDEEN, LEFT ONTO R57 TO GRAAFF REINET, THEN ALONG THE R61 TO OUEENSTOWN, RIGHT INTO ROBERTSON ROAD, RIGHT INTO CALDERWOOD STREET TO TAXI RANK IN CALDERWOOD STREET QUEENSTOWN, INTO R61 TO TAXI RANK IN UMTATA AND RETURN ALONG THE SAME ROUTE. ADDITIONAL AUTHORITY _____ KHAYELITSHA LONG DISTANCE ROUTES _____ L80 KHAYELITSHA - WILLOWVALE ------FROM TAXI RANK AT THE TREK GARAGE IN LANSDOWNE ROAD KHAYELITSHA, LEFT INTO MEW WAY, LEFT ONTO R300, ONTO N1 ALONG N1 TO BEAUFORT WEST, INTO DONKIN STREET, RIGHT INTO VOORTREKKER STREET, INTO R61, ALONG R61 TO ABERDEEN, LEFT ONTO R57 TO GRAAFF REINET, THEN ALONG THE R61 TO QUEENSTOWN, COFIMVABA, TSOMO, NGQAMAKHWE, BUTTERWORTH, IDUTYWA STRAIGHT TO WILLOWVALE AND RETURN. 537 KHAYELITSHA - EAST LONDON _____ FROM THE TREK GARAGE IN LANSDOWNE ROAD KHAYELITSHA, LEFT INTO MEW WAY, LEFT ONTO N2, LEFT ONTO R300, ONTO N1, ALONG N1 UNTIL BEAUFORT WEST, RIGHT TNTO R61, ALONG R61 TOWARDS GRAAFF REINETTE, TURN RIGHT TO PORT ELIZABETH, THROUGH JANSENVILLE, SOMERSET EAST, ADELAIDE, FORT BEAUFORT, MADALA, ALICE, KING WILLIAMS TOWN TO EAST LONDON AND RETURN ALONG THE SAME ROUTE. C38 KHAYELITSHA - QUEENSTOWN _____ FROM THE TAXI RANK AT THE TREK GARAGE IN LANSDOWNE ROAD KHAYELITSHA, LEFT INTO MEW WAY, LEFT ONTO R300, ONTO N1, ALONG N1 TO BEAUFORT WEST, INTO DONKIN STREET, RIGHT INTO VOORTREKKER STREET, INTO R61, ALONG R61 TO ABERDEEN, LEFT ONTO R57 TO GRAAFF REINET, THEN ALONG THE R61 TO QUEENSTOWN, RIGHT INTO ROBERTSON ROAD, RIGHT INTO CALDERWOOD STREET TO TAXI RANK IN CALDERWOOD STREET QUEENSTOWN AND RETURN ALONG THE SAME ROUTE. F55 KHAYELITSHA - KING WILLIAMSTOWN FROM TAXI RANK AT THE TREK GARAGE IN KHAYELITSHA, INTO LANSDOWNE ROAD, LEFT

INTO MEW WAY, RIGHT ONTO N2, ALONG N2 TO KING WILLIAMSTOWN AND RETURN ALONG THE SAME ROUTE. L79 KHAYELITSHA - LADY FRERE _____ FROM TAXI RANK AT THE TREK GARAGE IN LANSDOWNE ROAD KHAYELITSHA, LEFT INTO MEW WAY, LEFT ONTO R300, ONTO N1 ALONG N1 TO BEAUFORT WEST INTO DONKIN STREET, RIGHT INTO VOORTREKKER STREET, INTO R61, ALONG R61 TO ABERDEEN, LEFT ONTO R57 TO GRAAF REINET, THEN ALONG THE R61 TO QUEENSTOWN, STRAIGHT TO LADY FRERE AND RETURN THE SAME ROUTE. E9 KHAYELITSHA - EAST LONDON FROM TAXI RANK AT THE TREK GARAGE IN KHAYELITSHA, INTO LANSDOWNE ROAD, LEFT INTO MEW WAY, RIGHT ONTO N2, ALONG N2 TO KING WILLIAMSTOWN, ALONG N2 TO THE AMALINDA OFF-RAMP IN EAST LONDON, PROCEED ALONG THE OFF-RAMP TO THE STOP STREET, TURN RIGHT INTO VOORTREKKER ROAD AND PROCEED ALONG VOORTREKKER ROAD WHICH BECOMES AMALINDA MAIN ROAD TO THE FRERE HOSPITAL, TURN RIGHT INTO LENNOX ROAD AND PROCEED TO THE 4 WAY STOP AT THE ORIENTAL PLAZA, PROCEED ALONG MILNER ROAD TO THE STOP STREET, TURN RIGHT INTO ST. JOHN'S ROAD TO THE ROBOT, THEN TURN LEFT INTO NORT WEST EXPRESS WAY, PROCEED ALONG NORTH WEST EXPRESS WAY WHICH BECOMES BUFFALO STREET, TURN INTO EAST LONDON TAXI CITY RANK AND RETURN. E98 KHAYELITSHA - UMTATA _____ FROM THE TAXI RANK AT THE TREK GARAGE IN LANSDOWNE ROAD KHAYELITSHA, LEFT INTO MEW WAY, LEFT ONTO R300, ONTO N1, ALONG N1 TO BEAUFORT WEST, INTO DONKIN STREET, RIGHT INTO VOORTREKKER STREET, INTO R61, ALONG R61 TO ABERDEEN, LEFT ONTO R57 TO GRAAFF REINET, THEN ALONG THE R61 TO QUEENSTOWN, RIGHT INTO ROBERTSON ROAD, RIGHT INTO CALDERWOOD STREET TO TAXI RANK IN CALDERWOOD STREET QUEENSTOWN, INTO R61 TO TAXI RANK IN UMTATA AND RETURN ALONG THE SAME ROUTE. 060 KHAYELITSHA - MDANTSANE _____ FROM KHAYELITSHA LEFT INTO MEW WAY, LEFT ONTO R300, RIGHT ONTO N1 ALONG Ν1 TO BEAUFORT WEST RIGHT ONTO R61 TO ABERDEEN, RIGHT ONTO R63 TO KEISKAMMAHOEK, PROCEED ALONG R352 TO TANDALA, LEFT ONTO N2 TO KING WILLIAMS TOWN, RIGHT INTO WELLINGTON STREET TO TAXI RANK IN KING WILLIAMS TOWN, MDANTSANE AND RETURN THE SAME ROUTE. 061 KHAYELITSHA - MDANTSANE _____ FROM KHAYELITSHA LEFT INTO MEW WAY, RIGHT ONTO N2, PAST SOMERSET WEST, GRABOUW, CALEDON, SWELLENDAM, RIVERSDALE, GEORGE, KNYSNA, HUMANSDORP, PORT ELIZABETH, GRAHAMSTOWN TO FISH RIVER NEAR PEDDIE AND RAY TO KING WILLIAMS TOWN MDANTSANE AND RETURN THE SAME ROUTE. E97 KHAYELITSHA - MDANTSANE _____ FROM TAXI RANK AT THE TREK GARAGE IN KHAYELITSHA, INTO LANSDOWNE ROAD, LEFT INTO MEW WAY, RIGHT ONTO N2, ALONG N2 TO PORT ELIZABETH, INTO R72, ALONG R72 TO TAXI RANK IN MDANTSANE AND RETURN ALONG THE SAME ROUTE SUBJECT TO

No. 35418 223

THE CONDITION THAT ON THE FORWARD JOURNEY NO PASSENGERS ARE PICKED -UP AFTER LEAVING KHAYELITSHA AND ON THE RETURN JOURNEY NO PASSENGERS ARE DROPPED-OFF BEFORE REACHING KHAYELITSHA. M51 KHAYELITSHA - MATATIELE _____ FROM TAXI RANK AT THE TREK GARAGE IN LANSDOWNE ROAD KHAYELITSHA, LEFT TNTO MEW-WAY, LEFT ONTO R300, ONTO N1 ALONG N1 TO BEAUFORT WEST, INTO DONKIN STREET, RIGHT INTO VOORTREKKER STREET, INTO R61 TO ABERDEEN, LEFT ONTO R57 TO GRAAF REINET, LEFT ONTO N10 TO MIDDELBURG, LEFT ONTO R58 TO STEYNSBURG, MOLTENO, DORDRECHT, ELLIOT, INDWE, MACLAER, MOUNT FLETCHER STRAIGHT TO MATATIELE AND RETURN THE SAME ROUTE. E20 KHAYELITSHA - TSOLO _____ FROM TAXI RANK AT THE TREK GARAGE KHAYELITSHA, INTO LANSDOWNE ROAD, LEFT INTO MEW WAY, LEFT ONTO N2, ALONG N2, LEFT ONTO R300 TOWARDS N1, ONTO N1, ALONG N1 TO RICHMOND, RIGHT ONTO R398, ALONG R398 TO MIDDELBURG, ONTO R56, ALONG R56 TO INDWE, RIGHT ONTO R396, ALONG R396 TO TAXI RANK AT TSOLO AND RETURN ALONG THE SAME ROUTE. F61 KHAYELITSHA - TELLE BRIDGE ------FROM TAXI RANK AT TREK GARAGE IN LANSDOWNE ROAD KHAYELITSHA, LEFT INTO MEW WAY, LEFT ONTO N2, ALONG N2 TO R300, ONTO R300 TO N1, ONTO N1 TO COLESBERG, RIGHT ONTO R58 TO LADY GREY, RIGHT ONTO R393 TO STERKSPRUIT ONTO PALMIET ΑТ TELLE BRIDGE AND RETURN ALONG THE SAME ROUTE. KHAYELITSHA - EAST LONDON _____ FROM KHAYELITSHA, LEFT ONTO R300, ONTO N1, ALONG N1, TO BEAUFORT WEST, RIGHT INTO R61 TOWARDS GRAAF REINET, PEASTON, THROUGH JANSENVILLE, SOMERSET, BISHO, MDANTSANE, EAST LONDON AND RETURN THE SAME ROUTE. KHAYELITSHA - JOHNANNESBURG _____ FROM KHAYELITSHA INTO MEW WAY, RIGHT INTO N2 LEFT TO R300 ONTO N1 ALONG Ν1 TO LAINGSBURG, BEAUFORT WEST STRAIGHT INTO N1, THREE SISTER, TURN LEFT N12 VICTORIA WEST BRITSTOWN, HOPE TOWN, BLOEMHOF, KIMBERLEY, WARRENTON, HOPSTAD, VENTERSDORP, POTCHEFSTROOM, JOHANNESBURG AND RETURN. OP.8246339. (2) KAWA WALTER MONA WM ID NO 3506015286084. (3) DISTRICT: WYNBERG. POSTAL ADDRESS: 20 SOUTHERN CROSS, IKHWEZI PARK, KHAYELITSHA, 7784 C/O CODETA - KHAYELITSHA CODETA KUWAIT RANK; SOLOMON, TSHUKU AVE; TRUST FUND OFFICE, SITE C; KHAYELITSHA, 7784. (4) ADDITIONAL AUTHORITY, PERMIT NO. 1790321/0 FROM KAWA WALTER MONA WM (22 X PASSENGERS, DISTRICT: WYNBERG). (5) 1 X 22 PASSENGERS. (6) THE CONVEYANCE OF TAXI PASSENGERS. (7) AUTHORITY: Permit No. 1790321/0 607.KHAYELITSHA - CAPE TOWN ------FROM TAXI RANK AT SITE C, KHAYELITSHA, RIGHT INTO HOZA STREET, LEFT INTO LANSDOWNE ROAD TOWARDS MEW WAY, LEFT AT TRAFFIC SIGNAL AT MEW WAY, LEFT ONTO N2, PROCEED ALONG N2 WHICH BECOMES SETTLERS WAY, ALONG SETTLERS WAY,

INTO EASTERN BOULEVARD, LEFT INTO OSWALD PIROW STREET, RIGHT INTO TOP DECK CAPE TOWN RAILWAY STATION CAPE TOWN AND RETURN ALONG THE SAME ROUTE SUBJECT TO THE CONDITION THAT ON THE FORWARD JOURNEY NO PASSENGERS ARE PICKED-UP OR SET DOWN AFTER THE VEHICLE HAS LEFT KHAYELITSHA AND ONLY DROPPED-OFF AT TOP DECK CAPE TOWN RAILWAY STATION AND ON THE RETURN JOURNEY NO PASSENGERS BE PICKED-UP AFTER LEAVING TOP DECK CAPE TOWN RAILWAY STATION AND ONLY DROPPED-OFF AFTER REACHING KHAYELITSHA. PASSENGERS ARE NOT PICKED UP IN SEA POINT, 2) SUBJECT TO THE CONDITION THAT PASSENGERS ARE ONLY PICKED UP AT TOP DECK CAPE TOWN RAILWAY STATION ON THE RETURN JOURNEY AND 3) SUBJECT TO THE CONDITION THAT NO PASSENGERS ARE SET DOWN OR PICKED-UP ON WESTERN BOULEVARD. E79.KUWAIT - HARARE _____ FROM TAXI RANK IN SITE C KUWAIT, LEFT INTO SOLOMON TSHUKU STREET, LEFT TNTO MAPHONGWANA AVE, RIGHT INTO LANSDOWNE ROAD, INTO LUZUKO AND DRIFTSAND, INTO OLD FAURE ROAD, BACK INTO LANSDOWNE ROAD, RIGHT INTO MEW WAY, LEFT INTO PAMA ROAD, RIGHT INTO KUSANA ROAD, RIGHT INTO MAKABENI ROAD, LEFT INTO SPINE ROAD, LEFT INTO NTLAZANE ROAD, RIGHT INTO STEVE BIKO ROAD, LEFT TNTO BUKWAYO ROAD, RIGHT INTO NCUMO ROAD, RIGHT INTO FUNZA STREET, INTO KUYASA, INTO WALTER SISULU ROAD, INTO MAKAYA OSCAR MPETHA, INTO TAMBO ROAD, INTO BATANDWA NDONDO ROAD TO HARARE AND RETURN ALONG THE SAME ROUTE. E80.KUWAIT - MAKAYA FROM TAXI RANK IN SITE C KUWAIT, LEFT INTO SOLOMON TSHUKU STREET, LEFT INTO MAPHONGWANA AVE, RIGHT INTO LANSDOWNE ROAD, INTO LUZUKO AND DRIFTSAND, INTO OLD FAURE ROAD, BACK INTO LANSDOWNE ROAD, RIGHT INTO MEW WAY, LEFT INTO PAMA ROAD, RIGHT INTO KUSANA ROAD, RIGHT INTO MAKABENI ROAD, LEFT INTO SPINE ROAD, INTO LWANDLE DRIVE, INTO ALBERTINA SISULU, INTO MONGEZI ROAD, INTO LAWULO, RIGHT INTO LANSDOWNE ROAD, INTO TUTUAVE, RIGHT INTO LINDELA ROAD TO MAKAZA AND RETURN ALONG THE SAME ROUTE. E81.KUWAIT - MACASSAR _____ FROM TAXI RANK IN SITE C KUWAIT, RIGHT INTO SOLOMON TSHUKU STREET, LEFT INTO LANSDOWNE ROAD, RIGHT INTO MEW WAY, LEFT INTO PAMA ROAD, LEFT INTO BONGA DRIVE (M45), INTO SULANI DRIVE, INTO NYATHI AVE, INTO LANSDOWNE ROAD, RIGHT INTO FUKUTHA ROAD, INTO CEKECHA ROAD TO MACASSAR AND RETURN ALONG THESAME ROUTE. 536 KHAYELITSHA - UMTATA ****** FROM THE TREK GARAGE IN LANSDOWNE ROAD KHAYELITSHA, LEFT INTO MEW WAY, LEFT ONTO N2, LEFT ONTO R300, ONTO N1, ALONG N1 UNTIL BEAUFORT WEST, RIGHT INTO R61, ALONG R61 UNTIL UMTATA, R61 BECOMES

MAIN ROAD UMTATA TO TAXI RANK IN MAIN ROAD UMTATA AND RETURN ALONG THE SAME ROUTE 537 KHAYELITSHA - EAST LONDON FROM THE TREK GARAGE IN LANSDOWNE ROAD KHAYELITSHA, LEFT INTO MEW WAY, LEFT ONTO N2, LEFT ONTO R300, ONTO N1, ALONG N1 UNTIL BEAUFORT WEST, RIGHT INTO R61, ALONG R61 TOWARDS GRAAFF REINETTE, TURN RIGHT TO PORT ELIZABETH, THROUGH JANSENVILLE, SOMERSET EAST, ADELAIDE, FORT BEAUFORT, MADALA, ALICE, KING WILLIAMS TOWN TO EAST LONDON AND RETURN ALONG THE SAME ROUTE. C38 KHAYELITSHA - QUEENSTOWN ***** FROM THE TAXI RANK AT THE TREK GARAGE IN LANSDOWNE ROAD KHAYELITSHA, LEFT INTO MEW WAY, LEFT ONTO R300, ONTO N1, ALONG N1 TO BEAUFORT WEST, INTO DONKIN STREET, RIGHT INTO VOORTREKKER STREET, INTO R61, ALONG R61 TO ABERDEEN, LEFT ONTO R57 TO GRAAFF REINET, THEN ALONG THE R61 TO QUEENSTOWN, RIGHT INTO ROBERTSON ROAD, RIGHT INTO CALDERWOOD STREET TO TAXI RANK IN CALDERWOOD STREET QUEENSTOWN AND RETURN ALONG THE SAME ROUTE. E08 KHAYELITSHA - EAST LONDON ***** FROM TAXI RANK AT THE TREK GARAGE IN KHAYELITSHA, INTO LANSDOWNE ROAD, LEFT INTO MEW WAY, RIGHT ONTO N2, ALONG N2 TO PORT ELIZABETH, INTO R72, ALONG R72 TO TAXI RANK IN EAST LONDON AND RETURN ALONG THE SAME ROUTE. E09 KHAYELITSHA - EAST LONDON ****** FROM TAXI RANK AT THE TREK GARAGE IN KHAYELITSHA, INTO LANSDOWNE ROAD, LEFT INTO MEW WAY, RIGHT ONTO N2, ALONG N2 TO KING WILLIAMSTOWN, ALONG N2 TO THE AMALINDA OFF-RAMP INEAST LONDON, PROCEED ALONG THE OFF-RAMP TO THE STOP STREET, TURN RIGHT INTO VOORTREKKER ROAD AND PROCEED ALONG VOORTREKKER ROAD WHICH BECOMES AMALINDA MAIN ROAD TO THE FRERE HOSPITAL, TURN RIGHT INTO LENNOX ROAD AND PROCEED TO THE 4 WAY STOP AT THE ORIENTAL PLAZA, PROCEED ALONG MILNER ROAD TO THE STOP STREET, TURN RIGHT INTO ST. JOHN'S ROAD TO THE ROBOT, THEN TURN LEFT INTO NORT WEST EXPR Y WHICH BECOMES BUFFALO STREET, TURN INTO EAST LONDON TAXI CITY RANK AND RETURN ALONG THE SAME ROUTE. ADDITIONAL AUTHORITY _____ L80 KHAYELITSHA - WILLOWVALE FROM TAXI RANK AT THE TREK GARAGE IN LANSDOWNE ROAD KHAYELITSHA, LEFT INTO

MEW WAY, LEFT ONTO R300, ONTO N1 ALONG N1 TO BEAUFORT WEST, INTO DONKIN STREET, RIGHT INTO VOORTREKKER STREET, INTO R61, ALONG R61 TO ABERDEEN, LEFT ONTO R57 TO GRAAFF REINET, THEN ALONG THE R61 TO QUEENSTOWN, COFIMVABA, TSOMO, NGQAMAKHWE, BUTTERWORTH, IDUTYWA STRAIGHT TO WILLOWVALE AND RETURN. 537 KHAYELITSHA - EAST LONDON _____ FROM THE TREK GARAGE IN LANSDOWNE ROAD KHAYELITSHA, LEFT INTO MEW WAY, LEFT ONTO N2, LEFT ONTO R300, ONTO N1, ALONG N1 UNTIL BEAUFORT WEST, RIGHT INTO R61, ALONG R61 TOWARDS GRAAFF REINETTE, TURN RIGHT TO PORT ELIZABETH, THROUGH JANSENVILLE, SOMERSET EAST, ADELAIDE, FORT BEAUFORT, MADALA, ALICE, KING WILLIAMS TOWN TO EAST LONDON AND RETURN ALONG THE SAME ROUTE. C38 KHAYELITSHA - QUEENSTOWN _____ FROM THE TAXI RANK AT THE TREK GARAGE IN LANSDOWNE ROAD KHAYELITSHA, LEFT INTO MEW WAY, LEFT ONTO R300, ONTO N1, ALONG N1 TO BEAUFORT WEST, INTO DONKIN STREET, RIGHT INTO VOORTREKKER STREET, INTO R61, ALONG R61 TO ABERDEEN, LEFT ONTO R57 TO GRAAFF REINET, THEN ALONG THE R61 TO QUEENSTOWN, RIGHT INTO ROBERTSON ROAD, RIGHT INTO CALDERWOOD STREET TO TAXI RANK IN CALDERWOOD STREET QUEENSTOWN AND RETURN ALONG THE SAME ROUTE. F55 KHAYELITSHA - KING WILLIAMSTOWN _____ FROM TAXI RANK AT THE TREK GARAGE IN KHAYELITSHA, INTO LANSDOWNE ROAD, LEFT INTO MEW WAY, RIGHT ONTO N2, ALONG N2 TO KING WILLIAMSTOWN AND RETURN ALONG THE SAME ROUTE. L79 KHAYELITSHA - LADY FRERE FROM TAXI RANK AT THE TREK GARAGE IN LANSDOWNE ROAD KHAYELITSHA, LEFT INTO MEW WAY, LEFT ONTO R300, ONTO N1 ALONG N1 TO BEAUFORT WEST INTO DONKIN STREET, RIGHT INTO VOORTREKKER STREET, INTO R61, ALONG R61 TO ABERDEEN, LEFT ONTO R57 TO GRAAF REINET, THEN ALONG THE R61 TO QUEENSTOWN, STRAIGHT TO LADY FRERE AND RETURN THE SAME ROUTE. E9 KHAYELITSHA - EAST LONDON _____ FROM TAXI RANK AT THE TREK GARAGE IN KHAYELITSHA, INTO LANSDOWNE ROAD, LEFT INTO MEW WAY, RIGHT ONTO N2, ALONG N2 TO KING WILLIAMSTOWN, ALONG N2 TO THE AMALINDA OFF-RAMP IN EAST LONDON, PROCEED ALONG THE OFF-RAMP TO THE STOP STREET, TURN RIGHT INTO VOORTREKKER ROAD AND PROCEED ALONG VOORTREKKER ROAD WHICH BECOMES AMALINDA MAIN ROAD TO THE FRERE HOSPITAL, TURN RIGHT INTO LENNOX ROAD AND PROCEED TO THE 4 WAY STOP AT THE ORIENTAL PLAZA, PROCEED ALONG MILNER ROAD TO THE STOP STREET, TURN RIGHT INTO ST. JOHN'S ROAD TO THE ROBOT, THEN TURN LEFT INTO NORT WEST EXPRESS WAY, PROCEED ALONG NORTH WEST EXPRESS WAY WHICH BECOMES BUFFALO STREET, TURN INTO EAST LONDON TAXI CITY RANK AND RETURN. E98 KHAYELITSHA - UMTATA ------

FROM THE TAXI RANK AT THE TREK GARAGE IN LANSDOWNE ROAD KHAYELITSHA, LEFT

INTO MEW WAY, LEFT ONTO R300, ONTO N1, ALONG N1 TO BEAUFORT WEST, INTO DONKIN STREET, RIGHT INTO VOORTREKKER STREET, INTO R61, ALONG R61 TO ABERDEEN, LEFT ONTO R57 TO GRAAFF REINET, THEN ALONG THE R61 TO QUEENSTOWN, RIGHT INTO ROBERTSON ROAD, RIGHT INTO CALDERWOOD STREET TO TAXI RANK IN CALDERWOOD STREET QUEENSTOWN, INTO R61 TO TAXI RANK IN UMTATA AND RETURN ALONG THE SAME ROUTE. 060 KHAYELITSHA - MDANTSANE _____ FROM KHAYELITSHA LEFT INTO MEW WAY, LEFT ONTO R300, RIGHT ONTO N1 ALONG N1TO BEAUFORT WEST RIGHT ONTO R61 TO ABERDEEN, RIGHT ONTO R63 TO KEISKAMMAHOEK, PROCEED ALONG R352 TO TANDALA, LEFT ONTO N2 TO KING WILLIAMS TOWN, RIGHT INTO WELLINGTON STREET TO TAXI RANK IN KING WILLIAMS TOWN, MDANTSANE AND RETURN THE SAME ROUTE. 061 KHAYELITSHA - MDANTSANE _____ FROM KHAYELITSHA LEFT INTO MEW WAY, RIGHT ONTO N2, PAST SOMERSET WEST, GRABOUW, CALEDON, SWELLENDAM, RIVERSDALE, GEORGE, KNYSNA, HUMANSDORP, PORT ELIZABETH, GRAHAMSTOWN TO FISH RIVER NEAR PEDDIE AND RAY TO KING WILLIAMS TOWN MDANTSANE AND RETURN THE SAME ROUTE. E97 KHAYELITSHA - MDANTSANE _____ FROM TAXI RANK AT THE TREK GARAGE IN KHAYELITSHA, INTO LANSDOWNE ROAD, LEFT INTO MEW WAY, RIGHT ONTO N2, ALONG N2 TO PORT ELIZABETH, INTO R72, ALONG R72 TO TAXI RANK IN MDANTSANE AND RETURN ALONG THE SAME ROUTE SUBJECT TO THE CONDITION THAT ON THE FORWARD JOURNEY NO PASSENGERS ARE PICKED -UP AFTER LEAVING KHAYELITSHA AND ON THE RETURN JOURNEY NO PASSENGERS ARE DROPPED-OFF BEFORE REACHING KHAYELITSHA. M51 KHAYELITSHA - MATATIELE ------FROM TAXI RANK AT THE TREK GARAGE IN LANSDOWNE ROAD KHAYELITSHA, LEFT INTO MEW-WAY, LEFT ONTO R300, ONTO N1 ALONG N1 TO BEAUFORT WEST, INTO DONKIN STREET, RIGHT INTO VOORTREKKER STREET, INTO R61 TO ABERDEEN, LEFT ONTO R57 TO GRAAF REINET, LEFT ONTO N10 TO MIDDELBURG, LEFT ONTO R58 TO STEYNSBURG, MOLTENO, DORDRECHT, ELLIOT, INDWE, MACLAER, MOUNT FLETCHER STRAIGHT TO MATATIELE AND RETURN THE SAME ROUTE. E20 KHAYELITSHA - TSOLO _____ FROM TAXI RANK AT THE TREK GARAGE KHAYELITSHA, INTO LANSDOWNE ROAD, LEFT INTO MEW WAY, LEFT ONTO N2, ALONG N2, LEFT ONTO R300 TOWARDS N1, ONTO N1, ALONG N1 TO RICHMOND, RIGHT ONTO R398, ALONG R398 TO MIDDELBURG, ONTO R56, ALONG R56 TO INDWE, RIGHT ONTO R396, ALONG R396 TO TAXI RANK AT TSOLO AND RETURN ALONG THE SAME ROUTE. F61 KHAYELITSHA - TELLE BRIDGE FROM TAXI RANK AT TREK GARAGE IN LANSDOWNE ROAD KHAYELITSHA, LEFT INTO MEW WAY, LEFT ONTO N2, ALONG N2 TO R300, ONTO R300 TO N1, ONTO N1 TO COLESBERG,

RIGHT ONTO R58 TO LADY GREY, RIGHT ONTO R393 TO STERKSPRUIT ONTO PALMIET ΑТ TELLE BRIDGE AND RETURN ALONG THE SAME ROUTE. KHAYELITSHA - EAST LONDON _____ FROM KHAYELITSHA, LEFT ONTO R300, ONTO N1, ALONG N1, TO BEAUFORT WEST, RIGHT INTO R61 TOWARDS GRAAF REINET, PEASTON, THROUGH JANSENVILLE, SOMERSET, BISHO, MDANTSANE, EAST LONDON AND RETURN THE SAME ROUTE. KHAYELITSHA - JOHNANNESBURG ------FROM KHAYELITSHA INTO MEW WAY, RIGHT INTO N2 LEFT TO R300 ONTO N1 ALONG N1TO LAINGSBURG, BEAUFORT WEST STRAIGHT INTO N1, THREE SISTER, TURN LEFT N12 VICTORIA WEST BRITSTOWN, HOPE TOWN, BLOEMHOF, KIMBERLEY, WARRENTON, HOPSTAD, VENTERSDORP, POTCHEFSTROOM, JOHANNESBURG AND RETURN. OP.8246343. (2) KAWA WALTER MONA WM ID NO 3506015286084. (3) DISTRICT: WYNBERG. POSTAL ADDRESS: 20 SOUTHERN CROSS, IKHWEZI PARK, KHAYELITSHA, 7784 C/O CODETA - KHAYELITSHA CODETA KUWAIT RANK; SOLOMON, TSHUKU AVE; TRUST FUND OFFICE, SITE C; KHAYELITSHA, 7784. (4) ADDITIONAL AUTHORITY, PERMIT NO. 1527191/6 FROM KAWA WALTER MONA WM (15 X PASSENGERS, DISTRICT: WYNBERG). (5) 1 X 15 PASSENGERS. (6) THE CONVEYANCE OF TAXI PASSENGERS. (7) AUTHORITY: Permit No. 1527191/6 473 - KHAYELITSHA - SEA POINT -----FROM TAXI RANK AT SITE C KHAYELITSHA, LEFT INTO LANSDOWNE ROAD TOWARDS MEW WAY, LEFT AT TRAFFIC SIGNAL AT MEW WAY, LEFT ONTO N2, PROCEED ALONG N2 WHICH BECOMES SETTLERS WAY, ALONG SETTLERS WAY, EASTERN BOULEVARD, INTO TABLE BAY BOULEVARD, RIGHT INTO WESTERN BOULEVARD, ALONG WESTERN BOULEVARD, LEFT INTO ASHSTEAD ROAD, RIGHT INTO MAIN ROAD TO REGENT STREET, RIGHT INTO QUEENS ROAD SEA POINT AND RETURN AS FOLLOWS: INTO REGENT STREET, INTO MAIN ROAD, ALONG MAIN ROAD WHICH BECOMES SOMERSET ROAD, LEFT INTO BUITENGRACHT STREET, RIGHT INTO HANS STRIJDOM AVE, LEFT INTO HEERENGRACHT, RIGHT INTO HERTZOG BOULEVARD, RIGHT INTO OSWALD PIROW STREET, RIGHT INTO TOP DECK CAPE TOWN RAILWAY STATION, LEFT INTO OSWALD PIROW STREET, RIGHT INTO EASTERN BOULEVARD, SETTLERS WAY, N2, MEW WAY, LANSDOWNE ROAD TO SITE C KHAYELITSHA SUBJECT TO THE CONDITION THAT PASSENGERS ARE NOT PICKED UP IN SEA POINT AND SUBJECT FURTHER TO THE CONDITION THAT PASSENGERS ARE ONLY PICKED UP AT TOP DECK CAPE TOWN RAILWAY STATION ON THE RETURN JOURNEY. 607 KHAYELITSHA - CAPE TOWN _____ FROM TAXI RANK AT SITE C, KHAYELITSHA, RIGHT INTO HOZA STREET, LEFT INTO LANSDOWNE ROAD TOWARDS MEW WAY, LEFT AT TRAFFIC SIGNAL AT MEW WAY, LEFT ONTO N2, PROCEED ALONG N2 WHICH BECOMES SETTLERS WAY, ALONG SETTLERS WAY, INTO EASTERN BOULEVARD, LEFT INTO OSWALD PIROW STREET, RIGHT INTO TOP DECK CAPE TOWN RAILWAY STATION CAPE TOWN AND RETURN ALONG THE SAME ROUTE. D27 KHAYELITSHA - SEA POINT

FROM TAXI RANK AT SITE C KHAYELITSHA, LEFT INTO LANSDOWNE ROAD, LEFT INTO MEW WAY, LEFT ONTO N2, PROCEED ALONG N2

WHICH BECOMES SETTLERS WAY, ALONG SETTLERS WAY, INTO EASTERN BOULEVARD, INTO TABLE BAY BOULEVARD, INTO BUITENGRACHT STREET, RIGHT INTO SOMERSET ROAD, ALONG MAIN ROAD, INTO REGENT STREET SEA POINT AND RETURN AS FOLLOWS: INTO REGENT STREET, INTO MAIN ROAD, INTO SOMERSET ROAD, LEFT INTO BUITENGRACHT STREET, RIGHT INTO HANS STRIJDOM AVENUE, LEFT INTO HEERENGRACHT ROAD, RIGHT INTO HERTZOG BOULEVARD, RIGHT INTO OSWALD PIROW STREET, RIGHT INTO TOP DECK CAPE TOWN RAILWAY STATION CAPE TOWN, LEFT INTO OSWALD PIROW STREET, RIGHT INTO EASTERN BOULEVARD, INTO SETTLERS WAY, INTO MEW WAY, INTO LANSDOWNE ROAD TO TAXI RANK AT SITE C KHAYELITSHA SUBJECT TO THE FOLLOWING CONDITIONS: 1) THAT PASSENGERS ARE NOT PICKED UP IN SEA POINT, 2) SUBJECT TO THE CONDITION THAT PASSENGERS ARE ONLY PICKED UP AT TOP DECK CAPE TOWN RAILWAY STATION ON THE RETURN JOURNEY AND 3) SUBJECT TO THE CONDITION THAT NO PASSENGERS ARE SET DOWN OR PICKED-UP ON WESTERN BOULEVARD. E79 KUWAIT - HARARE _____ FROM TAXI RANK IN SITE C KUWAIT, LEFT INTO SOLOMON TSHUKU STREET, LEFT INTO MAPHONGWANA AVE, RIGHT INTO LANSDOWNE ROAD, INTO LUZUKO AND DRIFTSAND, INTO OLD FAURE ROAD, BACK INTO LANSDOWNE ROAD, RIGHT INTO MEW WAY, LEFT INTO PAMA ROAD, RIGHT INTO KUSANA ROAD, RIGHT INTO MAKABENI ROAD, LEFT INTO SPINE ROAD, LEFT INTO NTLAZANE ROAD, RIGHT INTO STEVE BIKO ROAD, LEFT TNTO BUKWAYO ROAD, RIGHT INTO NCUMO ROAD, RIGHT INTO FUNZA STREET, INTO KUYASA, INTO WALTER SISULU ROAD, INTO MAKAYA OSCAR MPETHA, INTO TAMBO ROAD, INTO BATANDWA NDONDO ROAD TO HARARE AND RETURN ALONG THE SAME ROUTE. E80 KUWAIT - MAKAZA FROM TAXI RANK IN SITE C KUWAIT, LEFT INTO SOLOMON TSHUKU STREET, LEFT INTO MAPHONGWANA AVE, RIGHT INTO LANSDOWNE ROAD, INTO LUZUKO AND DRIFTSAND, INTO OLD FAURE ROAD, BACK INTO LANSDOWNE ROAD, RIGHT INTO MEW WAY, LEFT INTO PAMA ROAD, RIGHT INTO KUSANA ROAD, RIGHT INTO MAKABENI ROAD, LEFT INTO SPINE ROAD, INTO LWANDLE DRIVE, INTO ALBERTINA SISULU, INTO MONGEZI ROAD, INTO LAWULO, RIGHT INTO LANSDOWNE ROAD, INTO TUTU AVE, RIGHT INTO LINDELA ROAD TO MAKAZA AND RETURN ALONG THE SAME ROUTE. E81 KUWAIT - MACASSAR _____ FROM TAXI RANK IN SITE C KUWAIT, RIGHT INTO SOLOMON TSHUKU STREET, LEFT INTO LANSDOWNE ROAD, RIGHT INTO MEW WAY, LEFT INTO PAMA ROAD, LEFT INTO BONGA DRIVE (M45), INTO SULANI DRIVE, INTO NYATHI AVE, INTO LANSDOWNE ROAD, RIGHT INTO FUKUTHAT ROAD, INTO CEKECHA ROAD TO MACASSAR AND RETURN ALONG THE SAME ROUTE. E98 KHAYELITSHA - UMTATA _____ FROM KHAYELITSA LEFT INTO MEW WAY LEFT ONTO R300 ONTO N1 ALONG N1 TO BEAUFORT WEST, INTO DONKIN STREET RIGHT INTO VOORTREKKER STREET, INTO R61 TO ABERDEEN LEFT ONTO R57 TO GRAAF REINET THEN ALONG THE R61 QUEENSTOWN, COFIMVABA, ENGCOBO, STRAIGHT TO UMTATA AND RETURN THE SAME ROUTE. L79 KHAYELITSHA - LADY FRERE

FROM KHAYELITSHA LEFT INTO MEW WAY LEFT ONTO N1 ALONG N1 TO BEAUFORT WEST. INTO DONKIN STREET RIGHT INTO VOORTREKKER STREET INTO R61 TO ALONG TO ABERDEEN, LEFT ONTO R57 TO GRAAF REINET, THEN ALONG THE R61 TO QUEENSTOWN, STRAIGHT TO LADY FRERE AND RETURN THE SAME ROUTE. F55 KHAYELITSHA - MDANTSANE _____ FROM KHAYELITSHA LEFT INTO MEW WAY LEFT ONTO R300, RIGHT ONTO N1 TO BEAUFORT WEST RIGHT ONTO R61 TO ABERDEEN, RIGHT ONTO R63 TO KIESKAMMAHOEK, PROCEED ALONG R352 TO TANDALA, LEFT ONTO N2 TO KING WILLIAM'S TOWN, RIGHT INTO WELLINGTON STREET TO TAXI RANK IN KING WILLIAM'S TOWN, MDANTSANE AND RETURN THE SAME ROUTE. E97 KHAYELITSHA - MDANTSANE _____ FROM KHAYELITSHA LEFT INTO MEW WAY RIGHT ONTO N2, PAST SOMERSET WEST, GRABOUW, CALEDON, SWELLENDAM, RIVERSDALE, GEORGE, KNYSNA, HUMANSDORP, PORT ELIZABETH, GRAHAMSTOWN, TO FISH RIVER NEAR PEDDIE AND RAY TO KING WILLIAM'S TOWN MDANTSANE AND RETURN THE SAME ROUTE. M44 KHAYELITSHA - MATATIELE _____ FROM KHAYELITSHA LEFT INTO MEW WAY ONTO R300, ONTO N1 ALONG THE N1 TO BEAUFORT WEST, INTO DONKIN STR RIGHT INTO VOORTREKKER RD INTO R61ALONG R61 TO ABERDEEN LEFT ONTO R57 TO GRAAF REINETT, LEFT ONTO N10 TO MIDDELBURG, LEFT ONTO R58 TO STEYNSBURG, MOLTENO, DODRECHT, ELLIOT, INDWE, MACLAER, MOUNT FLETCHER STRAIGHT TO MATATIELE AND RETURN ALONG THE SAME ROUTE. N89 KHAYELITSHA - CALA ------FROM KHAYELITSHA LEFT INTO MEW WAY ONTO R300, ONTO N1 ALONG N1 TO BEAUFORT WEST INTO DONKIN STREET, RIGHT INTO VOORTREKKER ROAD, INTO R61 ALONG R61 TO ABERDEEN LEFT ONTO R57 TO GRAAF REINET, LEFT ONTO N10 TO MIDDLEBURG, LEFT ONTO R58 TO STEYNSBURG, MOLTENO, DORDRECHT, ELLIOT, INDWE, CALA AND RETURN THE SAME ROUTE. E 20 KHAYELITSHA - TSOLO ------FROM KHAYELITSHA LEFT INTO MEW WAY ONTO R300, ONTO N1 ALONG N1 TO BEAUFORT WEST INTO DONKIN STREET, RIGHT INTO VOORTREKKER STREET, INTO R61 TO ABERDEEN LEFT ONTO R57 TO GRAAF REINET, LEFT ONTO N10 TO MIDDLEBURG, LEFT ONTO R58 TO STEYNSBURG, MOLTENO, DORDRECHT, ELLIOT, INDWE, MACLEAR, TSOLO AND RETURN THE SAME ROUTE. F61 KHAYELITSHA - TELLE BRIDGE _____ FROM KHAYELITSHA, LEFT INTO MEW WAY LEFT ONTO R300, ONTO N1 ALONG N1 TO BEAUFORT WEST, THREE SISTERS, RICHMOND, HANOVER COLESBERG, VENTERSTAD, BURGERSDORP, ALIWAL NORTH, LADY GREY, RIGHT ONTO R393 TO STERKSPUIT, PALMIET, AT TELLE BRIDGE AND RETURN THE SAME ROUTE. L80 KHAYELITSHA - WILLOWVALE _____ FROM KHAYELITSH, LEFT MEW WAY LEFT ONTO R300, ONTO N1, TO BEAUFORT WEST, INTO DONKIN STREET, RIGHT INTO VOORTREKKER STREET, INTO R61, ALONG TO

ABERDEEN, LEFT ONTO R57 TO GRAAF REINET, THEN ALONG THE R61 TO QUEENSTOWN, COFIMVABA, TSOMO, NGQAMAKHWE, BUTTERWORTH, IDUTYWA STRAIGHT TO WILLOWVALE AND RETURN THE SAME ROUTE. M 38 KHAYELITSHA - UMTATA _____ FROM KHAYELITSHA, LEFT ONTO R300, ONTO N1, ALONG N1 TO BEAUFORT WEST, RIGHT INTO R61 TOWARDS GRAAF REINET, PEASSTON, THROUGH JANSENVILLE, SOMERSET EAST, ADELAIDE, FORT BEAUFORT, MADALA, ALICE, KING WILLIAM'S TOWN, BISHO, KOMGA, BUTTERWORTH, IDUTYWA, UMTATA AND RETURN THE SAME. C38 KHAYELITSHA - QUEENSTOWN _____ FROM KHAYELITSHA, LEFT ONTO R300 ONTO N1, ALONG N1 TO BEAUFORT WEST, RIGHT INTO R61 TOWARDS GRAAF REINET, PEASTON, THROUGH JANSENVILLE, SOMERSET EAST. ADELAIDE, FORT BEAUFORT, TURN LEFT SEYMOUR, SADA, WHITTLESEA, CARTHCAT, QUEENSTOWN AND RETURN THE SAME ROUTE. E08 KHAYELITSHA - EAST LONDON ------FROM KHAYELITSHA, LEFT INTO MEW WAY, RIGHT ONTO N2, PASS SOMERSET WEST, GRABOUW, CALEDON, SWELLENDAM, RIVERSDALE, GEORGE, KNYSNA, HUMANSDORP, PORT ELIZABETH, GRAHAMSTOWN, FORT BEAUFORT, ALICE, KING WILLIAM'S TOWN, MDANTSANE, EAST LONDON AND RETURN THE SAME ROUTE. ADDITIONAL AUTHORITY -------KHAYELITSHA - JOHANNESBURG _____ -FROM KHAYELITHSA INTO MEW WAY, RIGHT INTO N2 LEFT TO R300 ONTO N1 ALONG N1 TO LAINGSBURG, BEAUFORT WEST STRAIGHT INTO N1 THEE SISTERS, TURN LEFT N12 VICTORIA WEST BRITSTOWN, HOPE TOWN, BLOEMHOF, KIMBERLY, WARENTON, HOPSTAD, VENTERSDORP, POTCHEFSTROOM, JOHANNESBURG STRAIGHT TO PRETORIA AND RETURN. OP.8246344. (2) GXILISHE IVY NOMISILE IN ID NO 4912230660088. (3) DISTRICT: WYNBERG. POSTAL ADDRESS: NO 122 BILI STREET, SITE B, KHAYELITSHA, 7784 C/O CODETA - KHAYELITSHA CODETA KUWAIT RANK; SOLOMON, TSHUKU AVE; TRUST FUND OFFICE, SITE C; KHAYELITSHA, 7784. (4) ADDITIONAL AUTHORITY, PERMIT NO. 1804166/0 FROM GXILISHE IVY NOMISILE IN (14 X PASSENGERS, DISTRICT: WYNBERG). (5) 1 X 14 PASSENGERS. (6) THE CONVEYANCE OF TAXI PASSENGERS. (7) AUTHORITY: Permit No. 1804166/0 F21 KHAYELITSHA - NYANGA ******************* FROM TAXI RANK AT SITE C KHAYELITSHA, RIGHT INTO SOLOMON TSHUKU AVE, RIGHT INTO LANSDOWNE ROAD, INTO LUZUKO LOCATION, ACROSS SYMPHONY WAY, CROSS EISLEBEN ROAD, RIGHT INTO EMMS DRIVE, RIGHT INTO TAXI RANK IN NYANGA AND RETURN ALONG THE SAME ROUTE SUBJECT TO THE CONDITION THAT PASSENGERS ARE ONLY DROPPED-OFF IN NYANGA AND NOT PICKED-UP. 409 KHAYELITSHA - MFULENI FROM SITE C KHAYELITSHA, LEFT INTO LANSDOWNE ROAD TOWARDS ROBOT AT MEW WAY AND LANSDOWNE ROAD, LEFT INTO MEW WAY, RIGHT INTO OU KAAPSE VLAKTE ROAD, LEFT INTO EERSTE RIVER WAY, LEFT INTO MAIN ROAD TO MFULENI TAXI RANK

MFULENI AND RETURN ALONG THE SAME ROUTE. E79 KUWAIT - HARARE ***** FROM TAXI RANK IN SITE C KUWAIT, LEFT INTO SOLOMON TSHUKU STREET, LEFT TNTO MAPHONGWANA AVE, RIGHT INTO LANSDOWNE ROAD, INTO LUZUKO AND DRIFTSAND, TNTO OLD FAURE ROAD, BACK INTO LANSDOWNE ROAD, RIGHT INTO MEW WAY, LEFT INTO PAMA ROAD, RIGHT INTO KUSANA ROAD, RIGHT INTO MAKABENI ROAD, LEFT INTO SPINE ROAD, LEFT INTO NTLAZANE ROAD, RIGHT INTO STEVE BIKO ROAD, LEFT TNTO BUKWAYO ROAD, RIGHT INTO NCUMO ROAD, RIGHT INTO FUNZA STREET, INTO KUYASA, INTO WALTER SISULU ROAD, INTO MAKAYA OSCAR MPETHA, INTO TAMBO ROAD, INTO BATANDWA NDONDO ROAD TO HARARE AND RETURN ALONG THE SAME ROUTE. E80 KUWAIT - MAKAZA FROM TAXI RANK IN SITE C KUWAIT, LEFT INTO SOLOMON TSHUKU STREET, LEFT INTO MAPHONGWANA AVE, RIGHT INTO LANSDOWNE ROAD, INTO LUZUKO AND DRIFTSAND, INTO OLD FAURE ROAD, BACK INTO LANSDOWNE ROAD, RIGHT INTO MEW WAY, LEFT INTO PAMA ROAD, RIGHT INTO KUSANA ROAD, RIGHT INTO MAKABENI ROAD, LEFT INTO SPINE ROAD, INTO LWANDLE DRIVE, INTO ALBERTINA SISULU, INTO MONGEZI ROAD, INTO LAWULO, RIGHT INTO LANSDOWNE ROAD, INTO TUTUAVE, RIGHT INTO LINDELA ROAD TO MAKAZA AND RETURN ALONG THE SAME ROUTE. ADDITIONAL AUTHORITY -------KHAYELITSHA LONG DISTANCE ROUTES ______ L80 KHAYELITSHA - WILLOWVALE _____ FROM TAXI RANK AT THE TREK GARAGE IN LANSDOWNE ROAD KHAYELITSHA, LEFT INTO MEW WAY, LEFT ONTO R300, ONTO N1 ALONG N1 TO BEAUFORT WEST, INTO DONKIN STREET, RIGHT INTO VOORTREKKER STREET, INTO R61, ALONG R61 TO ABERDEEN, LEFT ONTO R57 TO GRAAFF REINET, THEN ALONG THE R61 TO QUEENSTOWN, COFIMVABA, TSOMO, NGQAMAKHWE, BUTTERWORTH, IDUTYWA STRAIGHT TO WILLOWVALE AND RETURN. 537 KHAYELITSHA - EAST LONDON ------FROM THE TREK GARAGE IN LANSDOWNE ROAD KHAYELITSHA, LEFT INTO MEW WAY, TEET ONTO N2, LEFT ONTO R300, ONTO N1, ALONG N1 UNTIL BEAUFORT WEST, RIGHT INTO R61, ALONG R61 TOWARDS GRAAFF REINETTE, TURN RIGHT TO PORT ELIZABETH, THROUGH JANSENVILLE, SOMERSET EAST, ADELAIDE, FORT BEAUFORT, MADALA, ALICE, KING WILLIAMS TOWN TO EAST LONDON AND RETURN ALONG THE SAME ROUTE. C38 KHAYELITSHA - QUEENSTOWN _____ FROM THE TAXI RANK AT THE TREK GARAGE IN LANSDOWNE ROAD KHAYELITSHA, LEFT INTO MEW WAY, LEFT ONTO R300, ONTO N1, ALONG N1 TO BEAUFORT WEST, INTO DONKIN STREET, RIGHT INTO VOORTREKKER STREET, INTO R61, ALONG R61 TO ABERDEEN, LEFT ONTO R57 TO GRAAFF REINET, THEN ALONG THE R61 TO QUEENSTOWN, RIGHT INTO ROBERTSON ROAD, RIGHT INTO CALDERWOOD STREET TO TAXI RANK IN

CALDERWOOD STREET QUEENSTOWN AND RETURN ALONG THE SAME ROUTE. F55 KHAYELITSHA - KING WILLIAMSTOWN _____ FROM TAXI RANK AT THE TREK GARAGE IN KHAYELITSHA, INTO LANSDOWNE ROAD, LEFT INTO MEW WAY, RIGHT ONTO N2, ALONG N2 TO KING WILLIAMSTOWN AND RETURN ALONG THE SAME ROUTE. L79 KHAYELITSHA - LADY FRERE _____ FROM TAXI RANK AT THE TREK GARAGE IN LANSDOWNE ROAD KHAYELITSHA, LEFT INTO MEW WAY, LEFT ONTO R300, ONTO N1 ALONG N1 TO BEAUFORT WEST INTO DONKIN STREET, RIGHT INTO VOORTREKKER STREET, INTO R61, ALONG R61 TO ABERDEEN, LEFT ONTO R57 TO GRAAF REINET, THEN ALONG THE R61 TO QUEENSTOWN, STRAIGHT TO LADY FRERE AND RETURN THE SAME ROUTE. E9 KHAYELITSHA - EAST LONDON FROM TAXI RANK AT THE TREK GARAGE IN KHAYELITSHA, INTO LANSDOWNE ROAD, LEFT INTO MEW WAY, RIGHT ONTO N2, ALONG N2 TO KING WILLIAMSTOWN, ALONG N2 TO THE AMALINDA OFF-RAMP IN EAST LONDON, PROCEED ALONG THE OFF-RAMP TO THE STOP STREET, TURN RIGHT INTO VOORTREKKER ROAD AND PROCEED ALONG VOORTREKKER ROAD WHICH BECOMES AMALINDA MAIN ROAD TO THE FRERE HOSPITAL, TURN RIGHT INTO LENNOX ROAD AND PROCEED TO THE 4 WAY STOP AT THE ORIENTAL PLAZA, PROCEED ALONG MILNER ROAD TO THE STOP STREET, TURN RIGHT INTO ST. JOHN'S ROAD TO THE ROBOT, THEN TURN LEFT INTO NORT WEST EXPRESS WAY, PROCEED ALONG NORTH WEST EXPRESS WAY WHICH BECOMES BUFFALO STREET, TURN INTO EAST LONDON TAXI CITY RANK AND RETURN. E98 KHAYELITSHA - UMTATA _____ FROM THE TAXI RANK AT THE TREK GARAGE IN LANSDOWNE ROAD KHAYELITSHA, LEFT INTO MEW WAY, LEFT ONTO R300, ONTO N1, ALONG N1 TO BEAUFORT WEST, INTO DONKIN STREET, RIGHT INTO VOORTREKKER STREET, INTO R61, ALONG R61 TO ABERDEEN, LEFT ONTO R57 TO GRAAFF REINET, THEN ALONG THE R61 TO QUEENSTOWN, RIGHT INTO ROBERTSON ROAD, RIGHT INTO CALDERWOOD STREET TO TAXI RANK IN CALDERWOOD STREET QUEENSTOWN, INTO R61 TO TAXI RANK IN UMTATA AND RETURN ALONG THE SAME ROUTE. 060 KHAYELITSHA - MDANTSANE _____ FROM KHAYELITSHA LEFT INTO MEW WAY, LEFT ONTO R300, RIGHT ONTO N1 ALONG N1 TO BEAUFORT WEST RIGHT ONTO R61 TO ABERDEEN, RIGHT ONTO R63 TO KEISKAMMAHOEK, PROCEED ALONG R352 TO TANDALA, LEFT ONTO N2 TO KING WILLIAMS TOWN, RIGHT INTO WELLINGTON STREET TO TAXI RANK IN KING WILLIAMS TOWN, MDANTSANE AND RETURN THE SAME ROUTE. 061 KHAYELITSHA - MDANTSANE FROM KHAYELITSHA LEFT INTO MEW WAY, RIGHT ONTO N2, PAST SOMERSET WEST, GRABOUW, CALEDON, SWELLENDAM, RIVERSDALE, GEORGE, KNYSNA, HUMANSDORP, PORT ELIZABETH, GRAHAMSTOWN TO FISH RIVER NEAR PEDDIE AND RAY TO KING WILLIAMS TOWN MDANTSANE AND RETURN THE SAME ROUTE. E97 KHAYELITSHA - MDANTSANE

FROM TAXI RANK AT THE TREK GARAGE IN KHAYELITSHA, INTO LANSDOWNE ROAD, LEFT INTO MEW WAY, RIGHT ONTO N2, ALONG N2 TO PORT ELIZABETH, INTO R72, ALONG R72 TO TAXI RANK IN MDANTSANE AND RETURN ALONG THE SAME ROUTE SUBJECT TO THE CONDITION THAT ON THE FORWARD JOURNEY NO PASSENGERS ARE PICKED -UP AFTER LEAVING KHAYELITSHA AND ON THE RETURN JOURNEY NO PASSENGERS ARE DROPPED-OFF BEFORE REACHING KHAYELITSHA. M51 KHAYELITSHA - MATATIELE _____ FROM TAXI RANK AT THE TREK GARAGE IN LANSDOWNE ROAD KHAYELITSHA, LEFT TNTO MEW-WAY, LEFT ONTO R300, ONTO N1 ALONG N1 TO BEAUFORT WEST, INTO DONKIN STREET, RIGHT INTO VOORTREKKER STREET, INTO R61 TO ABERDEEN, LEFT ONTO R57 TO GRAAF REINET, LEFT ONTO N10 TO MIDDELBURG, LEFT ONTO R58 TO STEYNSBURG, MOLTENO, DORDRECHT, ELLIOT, INDWE, MACLAER, MOUNT FLETCHER STRAIGHT TO MATATIELE AND RETURN THE SAME ROUTE. E20 KHAYELITSHA - TSOLO _____ FROM TAXI RANK AT THE TREK GARAGE KHAYELITSHA, INTO LANSDOWNE ROAD, LEFT INTO MEW WAY, LEFT ONTO N2, ALONG N2, LEFT ONTO R300 TOWARDS N1, ONTO N1, ALONG N1 TO RICHMOND, RIGHT ONTO R398, ALONG R398 TO MIDDELBURG, ONTO R56, ALONG R56 TO INDWE, RIGHT ONTO R396, ALONG R396 TO TAXI RANK AT TSOLO AND RETURN ALONG THE SAME ROUTE. F61 KHAYELITSHA - TELLE BRIDGE _____ FROM TAXI RANK AT TREK GARAGE IN LANSDOWNE ROAD KHAYELITSHA, LEFT INTO MEW WAY, LEFT ONTO N2, ALONG N2 TO R300, ONTO R300 TO N1, ONTO N1 TO COLESBERG, RIGHT ONTO R58 TO LADY GREY, RIGHT ONTO R393 TO STERKSPRUIT ONTO PALMIET AΤ TELLE BRIDGE AND RETURN ALONG THE SAME ROUTE. KHAYELITSHA - EAST LONDON _____ FROM KHAYELITSHA, LEFT ONTO R300, ONTO N1, ALONG N1, TO BEAUFORT WEST, RIGHT INTO R61 TOWARDS GRAAF REINET, PEASTON, THROUGH JANSENVILLE, SOMERSET, BISHO, MDANTSANE, EAST LONDON AND RETURN THE SAME ROUTE. KHAYELITSHA - JOHNANNESBURG _____ FROM KHAYELITSHA INTO MEW WAY, RIGHT INTO N2 LEFT TO R300 ONTO N1 ALONG Ν1 TO LAINGSBURG, BEAUFORT WEST STRAIGHT INTO N1, THREE SISTER, TURN LEFT N12 VICTORIA WEST BRITSTOWN, HOPE TOWN, BLOEMHOF, KIMBERLEY, WARRENTON, HOPSTAD, VENTERSDORP, POTCHEFSTROOM, JOHANNESBURG AND RETURN. OP.8246511. (2) PINTO WP ID NO 7307215132087. (3) DISTRICT: SIMONSTAD. POSTAL ADDRESS: NO 24 MULLET CLOSE, MARINA DA GAMA, MUIZENBERG, 7945. (4) NEW APPLICATION. (5) 1 X 7 PASSENGERS. (6) THE CONVEYANCE OF OTHER. (7) AUTHORITY: CHARTER SERVICE _____ FROM PICK UP POINTS WITHIN A RADIUS OF 50KM FROM PLACE OF BUSINESS SITUATED

AT NO 24 MULLET CLOSE, MARINA DA GAMA, MUIZENBERG 7945 TO POINTS WITHIN THE

RSA AND RETURN. OP.8246514. (2) VAN TONDER JO-ANNE ELIZABETH JE ID NO 7309230322081. (3) DISTRICT: MALMESBURY. POSTAL ADDRESS: 6 WEAVER LAAN, ROBINVALE, ROBINVALE, 7349. (4) NEW APPLICATION. (5) 1 X 15 PASSENGERS. (6) THE CONVEYANCE OF OTHER. (7) AUTHORITY: SCHOLAR TRANSPORT _____ LEARNERS OF WESTFLEUR AND REYGERSDAL PRIMARY SCHOOLS AND LEARNERS FROM FEED MY LAMBS CRECHE FROM THEIR PLACES OF RESIDENCE TO THE SCHOOL PREMISES AND RETURN. AREAS OF PICK UP IS ATLANTIS. TIME TABLE _____ PICK UP:06H00 09H00 DROP OFF: 12H30 16HOO 18H00 (CRECHE) 16H00 CHARTER SERVICE _____ PICK UP POINTS WITHIN A RADIUS OF 50KMS FROM PLACE OF BUSINESS SITUATED AΤ 6 WEAVERLAAN, ROBINVALE, ATLANTIS TO POINTS WITHIN THE RSA AND RETURN. OP.8246515. (2) VAN TONDER JO-ANNE ELIZABETH JE ID NO 7309230322081. (3) DISTRICT: MALMESBURY. POSTAL ADDRESS: 6 WEAVER LAAN, ROBINVALE, ROBINVALE, 7349. (4) NEW APPLICATION. (5) 1 X 15 PASSENGERS. (6) THE CONVEYANCE OF OTHER. (7) AUTHORITY: SCHOLAR TRANSPORT _____ LEARNERS OF WESTFLEUR AND REYGERSDAL PRIMARY SCHOOLS AND LEARNERS FROM FEED MY LAMBS CRECHE FROM THEIR PLACES OF RESIDENCE TO THE SCHOOL PREMISES AND RETURN. AREAS OF PICK UP IS ATLANTIS. TIME TABLE _____ PICK UP:06H00 09H00 DROP OFF: 12H30 16HOO 18H00 (CRECHE) 16HOO CHARTER SERVICE _____ PICK UP POINTS WITHIN A RADIUS OF 50KMS FROM PLACE OF BUSINESS SITUATED ΑТ 6 WEAVERLAAN, ROBINVALE, ATLANTIS TO POINTS WITHIN THE RSA AND RETURN. OP.8246573. (2) RONEL COOPER TOURS ID NO 200614482623. (3) DISTRICT: SIMONSTAD. POSTAL ADDRESS: 20 MOUNTAIN ROAD, FISH HOEK, CAPE TOWN, 7985. (4) NEW APPLICATION. (5) 1 X 15 PASSENGERS. (6) THE CONVEYANCE OF OTHER. (7) AUTHORITY: CHARTER SERVICE _____ PICK UP POINTS WITHIN A RADIUS OF 35 KM FROM PLACE OF BUSINESS SITUATEDAT 41 SYCAMORE CRESCENT, SILVERGLADES, FISH HOEK TO POINTS WITHIN THE RSA AND RETURN. TOURIST SERVICE _____

PICK UP POINTS WITHIN A RADIUS OF 35 KM FROM PLACE OF BUSINESS SITUATED ΑТ 41 SYCAMORE CRESCENT, SILVERGLADES, FISH HOEK TO POINTS WITHIN THE RSA AND RETURN. OP.8246648. (2) RANOSI MOLEFI SIMON MS ID NO 6410265760087. (3) DISTRICT: CALEDON. POSTAL ADDRESS: P.O. BOX 1230, GRABOUW, 7160. (4) NEW APPLICATION. (5) 1 X 21 PASSENGERS. (6) THE CONVEYANCE OF TAXI PASSENGERS. (7) AUTHORITY: 627-GRABOUW - MOUNT FLETCHER _____ FROM TAXI RANK IN GRABOUW, INTO MAIN ROAD, LEFT INTO R321, ALONG R321 THROUGH VILLIERSDORP, ALONG R43, RIGHT INTO N1, ALONG N1 TO BEAUFORT WEST, RIGHT INTO R61 THROUGH GRAAFF REINETTE, ALONG N9 TO MIDDLEBURG, ALONG R56 THROUGH STEYNSBURG, MOLTENO, DORDRECHT, INDWE, ELLIOT, UGIE, MACLEAR TO MOUNT FLETCHER AND RETURN ALONG THE SAME ROUTE. 964-GRABOUW - KHAYELITSHA _____ FROM TAXI RANK AT THE PLAIN GRABOUW, INTO MAIN ROAD GRABOUW, ALONG MAIN ROAD UNTIL THE N2, RIGHT INTO THE N2 TO THE KHAYELITSHA OFF-RAMP, LEFT AT THE KHAYELITSHA OFF-RAMP TO TAXI RANK AT KHAYELITSHA AND RETURN ALONG THE SAME ROUTE. 949-GRABOUW - VILLIERSDORP _____ FROM TAXI RANK AT SHOPRITE GRABOUW, LEFT INTO MAIN ROAD, LEFT AT ELGIN STATION, INTO VYEBOOM ROAD, ALONG VYEBOOM ROAD TO TAXI RANK IN VILLIERSDORP AND RETURN ALONG THE SAME ROUTE. H71-GRABOUW - MQANDULI -----FROM GRABOUW TAXI RANK, TURN LEFT TO MAIN ROAD AND THEN TURN LEFT TO N2 ТΟ CALEDON, SWELLENDAM, RIVERSDAL, MOSSEL BAY, GEORGE, KNYSNA, PORT ELIZABETH, GRAHAMSTOWN, KING WILLIAMSTOWN TO R63 KOMGA, TURN LEFT TO N2 TO BUTTERWORTH, INDUTYWA THEN TURN RIGHT VIEDGESVILLE, ALONG UNKOWN ROAD TO MQANDULI AT TAXI RANK AND RETURN. 697-GRABOUW - PINEVIEW _____ FROM TAXI RANK AT SHOPRITE GRABOUW RIGHT INTO MAIN ROAD LEFT INTO OU KAAPSE ROAD LEFT INTO GAFFLEY STREET RIGHT INTO BOS STREET LEFT INTO OU KAAPSE ROAD RIGHT INTO STEENBRAS ROAD RIGHT INTO GRANNY SMITH STREET RIGHT INTO PARK STREET LEFT INTO OU KAAPSE ROAD PINEVIEW AND RETURN ALONG THE SAME ROUTE. F66-ROOIDAKKE GRABOUW - GRABOUW _____ FROM GRAVEL ROAD ROOIDAKKE SQUATTER CAMP GRABOUW, INTO STEENBRAS ROAD, RIGHT INTO OLD CAPE ROAD, INTO HILLSIDE MAIN ROAD, INTO MELROSE PLACE, RIGHT INTO BOS STREET, LEFT INTO GAFFLEY STREET, RIGHT INTO OLD CAPE ROAD, LEFT INTO WORCESTER STREET TO TAXI RANK AT THE PLAIN GRABOUW AND RETURN ALONG THE SAME ROUTE. D92-GRABOUW - CALEDON _____

FROM TAXI RANK ON THE PLAIN GRABOUW, LEFT INTO WORCESTER STREET, LEFT INTO MAIN ROAD, ALONG MAIN ROAD, LEFT ONTO N2, ALONG N2 TO CALEDON, RIGHT INTO HOOP STREET TURN-OFF, ALONG HOOP STREET TO POST OFFICE IN HOOP STREET CALEDON AND RETURN ALONG THE SAME ROUTE. 699-GRABOUW - VILLIERSDORP _____ FROM TAXI RANK AT SHOPRITE GRABOUW LEFT INTO MAIN ROAD LEFT TO ELGIN STATION AND OAK VALLEY FARM RETURN TO VILLIERSDORP ROAD RIGHT INTO GLEN ELGIN FARM RIGHT TO MARA FARM LEFT TO EIKENHOF FARM RETURN TO VILLIERSDORP ROAD TO VILLIERSDORP AND RETURN ALONG THE SAME ROUTE. 848-ROOIDAKKE CAMP GRABOUW - GRABOUW _____ FROM INDUSTRIAL STREET ROOIDAKKE CAMP GRABOUW INTO OU KAAPSE ROAD INTO MAIN STREET INTO WORCESTER TO THE PLAIN IN GRABOUW AND RETURN ALONG THE SAME ROUTE. 847-ROOIDAKKE CAMP GRABOUW - GRABOUW _____ FROM PARK STREET ROOIDAKKE CAMP GRABOUW INTO OU KAAPSE ROAD INTO MAIN STREET INTO WORCESTER TO THE PLAIN IN GRABOUW AND RETURN ALONG THE SAME ROUTE. 700-GRABOUW - VILJOENSHOOP ROAD _____ FROM TAXI RANK AT SHOPRITE GRABOUW LEFT INTO MAIN STREET RIGHT INTO PALMIETRIVIER FARM LEFT INTO N2 RIGHT INTO VILJOENSHOOP ROAD RIGHT INTO LORRAINE FARM LEFT INTO SHERWOOD FARM RIGHT INTO MARDALE FARM LEFT INTO WENKEM FARM LEFT INTO FRUIT DESPATCH LEFT INTO NORHAM FARM LEFT INTO VALLEY GREEN FARM RIGHT INTO MORESON FARM LEFT INTO MERRYELS FARM LEFT INTO ERICA FARM RIGHT INTO SONOP FARM LEFT INTO HELPMEKAAR FARM LEFT INTO FINE FARM LEFT INTO REST-ON-WOLD FARM RIGHT INTO BEA BURN FARM AUKDEARN FARM LEFT INTO WATERBLOM FARM LEFT INTO ROSENHOF FARM, CULEMBORG AND BERG EN DAL FARMS RETURN TO ROSENHOF LEFT INTO SPIOENKOP FARM LEFT INTO CANNINGCROFT FARM LEFT INTO SUNRIDGE FARM LEFT INTO WITERSET FARM RIGHT INTO BREEVLEI FARM RIGHT INTO TEXEL FARM RETURN TO BREEVLEI FARM RIGHT INTO BOERANG FARM RETURN TO SPIOENKOP FARM LEFT INTO LORRAINE FARM AND WAPADSKLOOF FARM RETURN TO SPIOENKOP FARM LEFT TO NIEMANSDRIVIER FARM AND PROTEA FARM RETURN TO SPIOENKOP FARM LEFT TO MATSI MAJURI FARM LEFT ΤO KRABBEFONTEIN FARM LEFT TO MONTEITH FARM RIGHT TO GEELBEKSVLEI FARM AND RETURN TO MORESON FARM LEFT TO PENTLANDS AND ARIESKRAAL FARMS RIGHT TO JUTLAND FARM LEFT TO ARUMDALE FARM LEFT TO KENTUCKY FARM RETURN TO LORRAINE FARM (HUXTER) LEFT TO DENNEGEUR FARM LEFT TO FLIGHT FARM LEFT TO DENNEGEURSKOOL RIGHT TO APPLEHWAITE FARM LEFT TO REMHOOGTE FARM LEFT TO EBENNAESER FARM RIGHT TO ELDORADO FARM RIGHT TO ONDER MISPAH FARM LEFT TO MON DESIR FARM LEFT TO OCEANIC FARM AND PANORAMA LEFT TO BO-MISPAH FARM LEFT TO GELUKSWAARTS FARM VILJOENSHOOP ROAD AND RETURN ALONG THE SAME ROUTE. 981-GRABOUW - KLEINMOND _____.

FROM TAXI RANK IN GRABOUW, LEFT INTO WORCESTER STREET, LEFT INTO MAIN ROAD, ONTO N2, LEFT AT GRAVEL ROAD AT BOTRIVER (R43), RIGHT INTO R44, ALONG R44 TO MAIN ROAD KLEINMOND, RIGHT INTO FYNBOS STREET TO SQUATTER CAMP AT KLEINMOND AND RETURN ALONG THE SAME ROUTE. 844-BEVERLEY HILL CAMP GRABOUW - GRABOUW _____ FROM MARINUS STREET GRABOUW INTO GAFFLEY STREET INTO OU KAAPSE ROAD INTO MAIN STREET INTO WORCESTER TO THE PLAIN IN GRABOUW AND RETURN ALONG THE SAME ROUTE. F8-GRABOUW - SOMERSET WEST -----FROM TAXI RANK IN GRABOUW, LEFT INTO WORCESTER STREET, INTO MAIN ROAD, RIGHT INTO OLD CAPE ROAD, LEFT INTO GAFFLEY ROAD, RIGHT INTO BOS STREET, LEFT INTO OLD CAPE ROAD, RIGHT ONTO N2, ALONG N2 TOWARDS SOMERSET WEST, RIGHT INTO VICTORIA STREET, LEFT INTO SARGEANT STREET, RIGHT INTO OAK STREET, LEFT INTO SPYKER STREET, RIGHT INTO DE BEERS LANE TO SOMERSET WEST RAILWAY STATION, INTO VICTORIA STREET, RIGHT INTO MAIN ROAD TO SHOPRITE SOMERSET WEST AND RETURN ALONG THE SAME ROUTE SUBJECT TO THE CONDITION THAT PASSENGERS ARE ONLY DROPPED-OFF IN SOMERSET WEST AND NOT PICKED-UP. F32-GRABOUW - GRABOUW _____ VANAF SITE VIEW GRABOUW, REGS IN TEN BRINKSTRAAT, LINKS IN STANLEY SHUMASTRAAT, REGS BOSSTRAAT, LINKS IN GAFFLEYSTRAAT, REGS IN OU KAAPSEWEG, LINKS IN HOOFWEG, LINKS IN WORCESTERSTRAAT, REGS TOT OP DIE PLEIN GRABOUW EN TERUG OOR DIESELFDE ROETE. 698-GRABOUW - HERMANUS _____ FROM TAXI RANK AT SHOPRITE GRABOUW LEFT INTO MAIN ROAD RIGHT ONTO N2 RIGHT TO HELDERFONTEIN RIGHT TO GLEM FRUIN FARM LEFT TO KROMCO FACTORY AND DE RUST FARM RETURN TO N2 LEFT INTO LEBANON RETURN TO N2 LEFT TO HOUWHOEK RETRUN TO N2 LEFT TO BOTRIVER RETURN TO N2 LEFT TO HERMANUS ROAD ALONG HERMANUS ROAD TILL HERMANUS AND RETURN ALONG THE SAME ROUTE. GRABOUW - QUMBU _____ FROM GRABOUW VILLIERSDORP, ALONG WORCESTER TO N1, TOUWSRIVER ALONG BEAUFORT WEST TO GRAAF REINET, CRADOCK, QUEENSTOWN, NGCOBO, MTATA, N2, QUMBU AND RETURN. OP.8246650. (2) GLOBAL CONTACTS CC ID NO CK9504234423. (3) DISTRICT: SIMONSTAD. POSTAL ADDRESS: APARTMENT 15 ONE CHAPMANS PEAK, CHAPMANS PEAK DRIVE, HOUT BAY, 7806. (4) NEW APPLICATION. (5) 1 X 7 PASSENGERS. (6) THE CONVEYANCE OF OTHER. (7) AUTHORITY: CHARTER SERVICE FROM PICK UP POINTS SITUATED WITHIN A RADIUS OF 50 KM FROM PLACE OF BUSINESS SITUATED AT APARTMENT 15, ONE CHAPMANS PEAK, CHAPMANS PEAK DRIVE. HOUT BAY TO POINTS WITHIN THE REPUBLIC OF SOUTH AFRICA AND RETURN. TOURIST SERVICE _ _ _ _ _ _ _ _ _ _ _ _ _ _ _ _ FROM PICK UP POINTS SITUATED WITHIN A RADIUS OF 50 KM FROM PLACE OF

BUSINESS SITUATED AT APARTMENT 15, ONE CHAPMANS PEAK, CHAPMANS PEAK DRIVE. HOUT BAY TO POINTS WITHIN THE REPUBLIC OF SOUTH AFRICA AND RETURN. OP.8246652. (2) GEBE MAGUMBI M ID NO 7206245787086. (3) DISTRICT: KUILSRIVIER. POSTAL ADDRESS: 10 ALMARIE STREET, KUILSRIVER, KUILSRIVER, 7580. (4) NEW APPLICATION. (5) 1 X 16 PASSENGERS. (6) THE CONVEYANCE OF OTHER. (7) AUTHORITY: CHARTER SERVICE _____ FROM PICK UP POINTS SITUATED WITHIN A RADIUS OF 35 KM FROM PLACE OF BUSINESS SITUATED AT NO 10 ALMARIE STREET, KUILS RIVER TO POINTS WITHIN THE REPUBLIC OF SOUTH AFRICA AND RETURN. OP.8246653. (2) MATSOTSO VUYISILE V ID NO 7301106368082. (3) DISTRICT: BELLVILLE. POSTAL ADDRESS: 28543 WALLACEDENE, KRAAIFONTEIN, CAPE TOWN, 7570. (4) NEW APPLICATION. (5) 1 X 14 PASSENGERS. (6) THE CONVEYANCE OF OTHER. (7) AUTHORITY: CHARTER SERVICE _____ FROM PICK UP POINTS WITHIN A RADIUS OF 25 KM FROM PLACE OF BUSINESS SITUATED AT 28543 DNONDO STREET, WALLACENDENE TO POINTS WITHIN THE REPUBLIC OF SOUTH AFRICA AND RETURN. OP.8246654. (2) RANOSI MOLEFI SIMON MS ID NO 6410265760087. (3) DISTRICT: CALEDON. POSTAL ADDRESS: P.O. BOX 1230, GRABOUW, 7160. (4) ADDITIONAL AUTHORITY, PERMIT NO. 1792500/0 FROM RANOSI MOLEFI SIMON MS (15 X PASSENGERS, DISTRICT: CALEDON). (5) 1 X 15 PASSENGERS. (6) THE CONVEYANCE OF TAXI PASSENGERS. (7) AUTHORITY: Permit No. 1792500/0 981-GRABOUW - KLEINMOND _____ FROM TAXI RANK IN GRABOUW, LEFT INTO WORCESTER STREET, LEFT INTO MAIN ROAD, ONTO N2, LEFT AT GRAVEL ROAD AT BOTRIVER (R43), RIGHT INTO R44, ALONG R44 TO MAIN ROAD KLEINMOND, RIGHT INTO FYNBOS STREET TO SQUATTER CAMP AT KLEINMOND AND RETURN ALONG THE SAME ROUTE. H71-GRABOUW - MQANDULI _____ FROM GRABOUW TAXI RANK, TURN LEFT TO MAIN ROAD AND THEN TURN LEFT TO N2 TO CALEDON, SWELLENDAM, RIVERSDAL, MOSSEL BAY, GEORGE, KNYSNA, PORT ELIZABETH, GRAHAMSTOWN, KING WILLIAMSTOWN TO R63 KOMGA, TURN LEFT TO N2 TO BUTTERWORTH, INDUTYWA THEN TURN RIGHT VIEDGESVILLE, ALONG UNKOWN ROAD TO MQANDULI AT TAXI RANK AND RETURN. ADDITIONAL AUTHORITY _____ 627-GRABOUW - MOUNT FLETCHER _____ FROM TAXI RANK IN GRABOUW, INTO MAIN ROAD, LEFT INTO R321, ALONG R321 THROUGH VILLIERSDORP, ALONG R43, RIGHT INTO N1, ALONG N1 TO BEAUFORT WEST, RIGHT INTO R61 THROUGH GRAAFF REINETTE, ALONG N9 TO MIDDLEBURG, ALONG R56 THROUGH STEYNSBURG, MOLTENO, DORDRECHT, INDWE, ELLIOT, UGIE, MACLEAR TO MOUNT FLETCHER AND RETURN ALONG THE SAME ROUTE.

964-GRABOUW - KHAYELITSHA FROM TAXI RANK AT THE PLAIN GRABOUW, INTO MAIN ROAD GRABOUW, ALONG MAIN ROAD UNTIL THE N2, RIGHT INTO THE N2 TO THE KHAYELITSHA OFF-RAMP, LEFT AT THE KHAYELITSHA OFF-RAMP TO TAXI RANK AT KHAYELITSHA AND RETURN ALONG THE SAME ROUTE. F66-ROOIDAKKE GRABOUW - GRABOUW ------FROM GRAVEL ROAD ROOIDAKKE SQUATTER CAMP GRABOUW, INTO STEENBRAS ROAD, RIGHT INTO OLD CAPE ROAD, INTO HILLSIDE MAIN ROAD, INTO MELROSE PLACE, RIGHT INTO BOS STREET, LEFT INTO GAFFLEY STREET, RIGHT INTO OLD CAPE ROAD, LEFT INTO WORCESTER STREET TO TAXI RANK AT THE PLAIN GRABOUW AND RETURN ALONG THE SAME ROUTE. D92-GRABOUW - CALEDON _____ FROM TAXI RANK ON THE PLAIN GRABOUW, LEFT INTO WORCESTER STREET, LEFT TNTO MAIN ROAD, ALONG MAIN ROAD, LEFT ONTO N2, ALONG N2 TO CALEDON, RIGHT INTO HOOP STREET TURN-OFF, ALONG HOOP STREET TO POST OFFICE IN HOOP STREET CALEDON AND RETURN ALONG THE SAME ROUTE. 699-GRABOUW - VILLIERSDORP _____ FROM TAXI RANK AT SHOPRITE GRABOUW LEFT INTO MAIN ROAD LEFT TO ELGIN STATION AND OAK VALLEY FARM RETURN TO VILLIERSDORP ROAD RIGHT INTO GLEN ELGIN FARM RIGHT TO MARA FARM LEFT TO EIKENHOF FARM RETURN TO VILLIERSDORP ROAD TO VILLIERSDORP AND RETURN ALONG THE SAME ROUTE. 848-ROOIDAKKE CAMP GRABOUW - GRABOUW _____ FROM INDUSTRIAL STREET ROOIDAKKE CAMP GRABOUW INTO OU KAAPSE ROAD INTO MAIN STREET INTO WORCESTER TO THE PLAIN IN GRABOUW AND RETURN ALONG THE SAME ROUTE. 847-ROOIDAKKE CAMP GRABOUW - GRABOUW _____ FROM PARK STREET ROOIDAKKE CAMP GRABOUW INTO OU KAAPSE ROAD INTO MAIN STREET INTO WORCESTER TO THE PLAIN IN GRABOUW AND RETURN ALONG THE SAME ROUTE. 964-GRABOUW - KHAYELITSHA _____ FROM TAXI RANK AT THE PLAIN GRABOUW, INTO MAIN ROAD GRABOUW, ALONG MAIN ROAD UNTIL THE N2, RIGHT INTO THE N2 TO THE KHAYELITSHA OFF-RAMP, LEFT AT THE KHAYELITSHA OFF-RAMP TO TAXI RANK AT KHAYELITSHA AND RETURN ALONG THE SAME ROUTE. GRABOUW - QUMBU _____ FROM GRABOUW VILLIERSDORP, ALONG WORCESTER TO N1, TOUWSRIVER ALONG BEAUFORT WEST TO GRAAF REINET, CRADOCK, QUEENSTOWN, NGCOBO, MTATA, N2, QUMBU AND RETURN. 697-GRABOUW - PINEVIEW _____ FROM TAXI RANK AT SHOPRITE GRABOUW RIGHT INTO MAIN ROAD LEFT INTO OU KAAPSE ROAD LEFT INTO GAFFLEY STREET RIGHT INTO BOS STREET LEFT INTO OU KAAPSE ROAD RIGHT INTO STEENBRAS ROAD RIGHT INTO GRANNY SMITH STREET RIGHT INTO PARK STREET LEFT INTO OU KAAPSE ROAD PINEVIEW AND RETURN ALONG THE SAME

ROUTE. 698-GRABOUW - HERMANUS _____ FROM TAXI RANK AT SHOPRITE GRABOUW LEFT INTO MAIN ROAD RIGHT ONTO N2 RIGHT TO HELDERFONTEIN RIGHT TO GLEM FRUIN FARM LEFT TO KROMCO FACTORY AND DE RUST FARM RETURN TO N2 LEFT INTO LEBANON RETURN TO N2 LEFT TO HOUWHOEK RETRUN TO N2 LEFT TO BOTRIVER RETURN TO N2 LEFT TO HERMANUS ROAD ALONG HERMANUS ROAD TILL HERMANUS AND RETURN ALONG THE SAME ROUTE. 700-GRABOUW - VILJOENSHOOP ROAD ______ FROM TAXI RANK AT SHOPRITE GRABOUW LEFT INTO MAIN STREET RIGHT INTO PALMIETRIVIER FARM LEFT INTO N2 RIGHT INTO VILJOENSHOOP ROAD RIGHT INTO LORRAINE FARM LEFT INTO SHERWOOD FARM RIGHT INTO MARDALE FARM LEFT INTO WENKEM FARM LEFT INTO FRUIT DESPATCH LEFT INTO NORHAM FARM LEFT INTO VALLEY GREEN FARM RIGHT INTO MORESON FARM LEFT INTO MERRYELS FARM LEFT INTO ERICA FARM RIGHT INTO SONOP FARM LEFT INTO HELPMEKAAR FARM LEFT INTO FINE FARM LEFT INTO REST-ON-WOLD FARM RIGHT INTO BEA BURN FARM AUKDEARN FARM LEFT INTO WATERBLOM FARM LEFT INTO ROSENHOF FARM, CULEMBORG AND BERG EN DAL FARMS RETURN TO ROSENHOF LEFT INTO SPIOENKOP FARM LEFT INTO CANNINGCROFT FARM LEFT INTO SUNRIDGE FARM LEFT INTO WITERSET FARM RIGHT INTO BREEVLEI FARM RIGHT INTO TEXEL FARM RETURN TO BREEVLEI FARM RIGHT INTO BOERANG FARM RETURN TO SPIOENKOP FARM LEFT INTO LORRAINE FARM AND WAPADSKLOOF FARM RETURN TO SPIOENKOP FARM LEFT TO NIEMANSDRIVIER FARM AND PROTEA FARM RETURN TO SPIOENKOP FARM LEFT TO MATSI MAJURI FARM LEFT ΤO KRABBEFONTEIN FARM LEFT TO MONTEITH FARM RIGHT TO GEELBEKSVLEI FARM AND RETURN TO MORESON FARM LEFT TO PENTLANDS AND ARIESKRAAL FARMS RIGHT TO JUTLAND FARM LEFT TO ARUMDALE FARM LEFT TO KENTUCKY FARM RETURN TO LORRAINE FARM (HUXTER) LEFT TO DENNEGEUR FARM LEFT TO FLIGHT FARM LEFT TO DENNEGEURSKOOL RIGHT TO APPLEHWAITE FARM LEFT TO REMHOOGTE FARM LEFT TO EBENNAESER FARM RIGHT TO ELDORADO FARM RIGHT TO ONDER MISPAH FARM LEFT TO MON DESIR FARM LEFT TO OCEANIC FARM AND PANORAMA LEFT TO BO-MISPAH FARM LEFT TO GELUKSWAARTS FARM VILJOENSHOOP ROAD AND RETURN ALONG THE SAME ROUTE. 844-BEVERLEY HILL CAMP GRABOUW - GRABOUW _____ FROM MARINUS STREET GRABOUW INTO GAFFLEY STREET INTO OU KAAPSE ROAD INTO MAIN STREET INTO WORCESTER TO THE PLAIN IN GRABOUW AND RETURN ALONG THE SAME ROUTE. F8-GRABOUW - SOMERSET WEST -------FROM TAXI RANK IN GRABOUW, LEFT INTO WORCESTER STREET, INTO MAIN ROAD, RIGHT INTO OLD CAPE ROAD, LEFT INTO GAFFLEY ROAD, RIGHT INTO BOS STREET, LEFT INTO OLD CAPE ROAD, RIGHT ONTO N2, ALONG N2 TOWARDS SOMERSET WEST, RIGHT INTO VICTORIA STREET, LEFT INTO SARGEANT STREET, RIGHT INTO OAK STREET, LEFT INTO SPYKER STREET, RIGHT INTO DE BEERS LANE TO SOMERSET WEST RAILWAY STATION, INTO VICTORIA STREET, RIGHT INTO MAIN ROAD TO SHOPRITE SOMERSET WEST AND RETURN ALONG THE SAME ROUTE SUBJECT TO THE CONDITION THAT PASSENGERS ARE ONLY DROPPED-OFF IN SOMERSET WEST AND NOT PICKED-UP.

F32-GRABOUW - GRABOUW

VANAF SITE VIEW GRABOUW, REGS IN TEN BRINKSTRAAT, LINKS IN STANLEY SHUMASTRAAT, REGS BOSSTRAAT, LINKS IN GAFFLEYSTRAAT, REGS IN OU KAAPSEWEG, LINKS IN HOOFWEG, LINKS IN WORCESTERSTRAAT, REGS TOT OP DIE PLEIN GRABOUW EN TERUG OOR DIESELFDE ROETE. OP.8246655. (2) RANOSI MOLEFI SIMON MS ID NO 6410265760087. (3) DISTRICT: CALEDON. POSTAL ADDRESS: P.O. BOX 1230, GRABOUW, 7160. (4) ADDITIONAL AUTHORITY, PERMIT NO. 1785525/1 FROM RANOSI MOLEFI SIMON MS (22 X PASSENGERS, DISTRICT: CALEDON). (5) 1 X 22 PASSENGERS. (6) THE CONVEYANCE OF TAXI PASSENGERS. (7) AUTHORITY: Permit No. 1785525/1 697 GRABOUW - PINEVIEW VANAF TAXI STAANPLEK TE SHOPRITE GRABOUW, REGS IN HOOFWEG, LINKS IN OU KAAPSEWEG, LINKS IN GAFFLEYSTRAAT, REGS IN BOSSTRAAT, LINKS IN OU KAAPSEWEG, REGS IN STEENBRASWEG, REGS IN GRANNY SMITHSTRAAT, REGS IN PARKSTRAAT, LINKS IN OU KAAPSEWEG PINEVIEW EN TERUG OOR DIESELFDE ROETE. 981 GRABOUW - KLEINMOND _____ FROM TAXI RANK IN GRABOUW, LEFT INTO WORCESTER STREET, LEFT INTO MAIN ROAD, ONTO N2, LEFT AT GRAVEL ROAD AT BOTRIVER (R43), RIGHT INTO R44, ALONG R44 TO MAIN ROAD KLEINMOND, RIGHT INTO FYNBOS STREET TO SQUATTER CAMP AT KLEINMOND AND RETURN ALONG THE SAME ROUTE. 700 GRABOUW - VILJOENSHOOPPAD _____ VANAF TAXI STAANPLEK TE SHOPRITE GRABOUW, LINKS IN HOOFSTRAAT, REGS IN PALMIETRIVIER PLAAS, LINKS IN N2, REGS IN VILJOENSHOOP PAD, REGS IN LORRAINE PLAAS, LINKS IN SHERWOOD PLAAS, REGS IN MARDALE PLAAS, LINKS IN WENKEM, LINKS IN FRUIT DESPATCH, LINKS IN NORHAM PLAAS, LINKS IN VALLEY GREEN PLAAS, REGS IN MORESON PLAAS, LINKS IN MERRYELS PLAAS, LINKS IN ERICA PLAAS, REGS IN SONOP PLAAS, LINKS IN HELPMEKAAR PLAAS, LINKS IN FINE PLAAS, LINKS IN REST-ON-WOLD PLAAS, REGS IN BEA BURN PLAAS, AULDEARN PLAAS, LINKS IN WATERBLOM PLAAS, LINKS IN ROSENHOF PLAAS, CULEMBORG EN BERG EN DAL PLASE, TERUG NA ROSENHOF, LINKS IN SPIOENKOP PLAAS, LINKS IN CANNINGCROFT PLAAS, LINKS IN SUNRIDGE PLAAS, LINKS IN WITERSET PLAAS, REGS IN BREËVLEI PLAAS, REGS IN TEXEL PLAAS, TERUG NA BREËVLEI PLAAS, REGS IN BOEMERANG, TERUG NA SPIOENKOP PLAAS, LINKS NA NIEMANDSRIVIER PLAAS EN PROTEA PLAAS, TERUG NA SPIOENKOP PLAAS, LINKS NA MATSI MAJURI PLAAS, LINKS NA KRABBEFONTEIN PLAAS, LINKS NA MONTEITH PLAAS, REGS NA GEELBEKSVLEI PLAAS ΕN TERUG NA MORESON PLAAS, LINKS NA PENTLANDS EN ARIESKRAAL PLASE, REGS NA JUTLAND PLAAS, LINKS NA ARUMDALE PLAAS, LINKS NA KENTUCKY PLAAS EN TERUG NA LORRAINE PLAAS (HUXTER), LINKS NA DENNEGEUR PLAAS, LINKS NA FLIGHT FARM, LINKS NA DENNEGEURSKOOL, REGS NA APPLETHWAITE PLAAS, LINKS NA REMHOOGTE PLAAS, LINKS NA EBENAESER PLAAS, REGS NA ELDORADO PLAAS, REGS NA ONDER MISPAH PLAAS, LINKS NA MON DESIR PLAAS, LINKS NA OCEANIC PLAAS EN PANORAMA, LINKS NA BO-MISPAH, LINKS NA GELUKWAARTS PLAAS VILJOENSHOOP PAD EN TERUG OOR DIESELFDE ROETE 698 GRABOUW - HERMANUS

VANAF TAXI STAANPLEK TE SHOPRITE GRABOUW, LINKS IN HOOFWEG, REGS IN N2, REGS NA HELDERFONTEIN, REGS NA GLEN FRUIN PLAAS, LINKS NA KROMCO FABRIEK ΕN DE RUST PLAAS, TERUG NA N2, LINKS NA LEBANON, TERUG NA N2, LINKS NA HOUWHOEK, TERUG NA N2, LINKS NA BOTRIVIER, TERUG NA N2, LINKS NA HERMANUS PAD, LANGS HERMANUS PAD TOT BY HERMANUS EN TERUG OOR DIESELFDE ROETE. 699 GRABOUW - VILLIERSDORP _____ VANAF TAXI STAANPLEK TE SHOPRITE GRABOUW, LINKS IN HOOFWEG, LINKS IN NA ELGIN STASIE EN OAK VALLEY PLAAS, TERUG IN VILLIERSDORP PAD, REGS IN NA GLEN ELGIN PLAAS, REGS NA MARA PLAAS, LINKS NA EIKENHOF PLAAS, WEER IN VILLIERSDORP PAD NA VILLIERSDORP EN TERUG OOR DIESELFDE ROETE. 850 GRABOUW - MATATIELE _____ FROM TAXI RANK IN GRABOUW, INTO MAIN ROAD, LEFT INTO R321, ALONG R321 THROUGH VILLIERSDORP, ALONG R43, RIGHT INTO N1, ALONG N1 TO BEAUFORT WEST, RIGHT INTO R61 THROUGH GRAAFF REINETTE, ALONG N9 TO MIDDLEBURG, ALONG R56 THROUGH STEYNSBURG, MOLTENO, DORDRECHT, INDWE, ELLIOT, UGIE, MACLEAR, MOUNT FLETCHER TO MATATIELE AND RETURN ALONG THE SAME ROUTE.SUBJECT TO THE CONDITION THAT NO PASSENGERS ARE PICKED UP AFTER LEAVING GRABOUW ON THE FORWARD JOURNEY AND NO PASSENGERS ARE SET DOWN BEFORE REACHING GRABOUW ON THE RETURN JOURNEY. 964 GRABOUW - KHAYELITSHA _____ FROM TAXI RANK AT THE PLAIN GRABOUW, INTO MAIN ROAD GRABOUW, ALONG MAIN ROAD UNTIL THE N2, RIGHT INTO THE N2 TO THE KHAYELITSHA OFF-RAMP, LEFT AT THE KHAYELITSHA OFF-RAMP TO TAXI RANK AT KHAYELITSHA AND RETURN ALONG THE SAME ROUTE. 949 GRABOUW - VILLIERSDORP _____ FROM TAXI RANK AT SHOPRITE GRABOUW, LEFT INTO MAIN ROAD, LEFT AT ELGIN STATION, INTO VYEBOOM ROAD, ALONG VYEBOOM ROAD TO TAXI RANK IN VILLIERSDORP AND RETURN ALONG THE SAME ROUTE. ADDITIONAL AUTHORITY _____ 848-ROOIDAKKE CAMP GRABOUW - GRABOUW -----FROM INDUSTRIAL STREET ROOIDAKKE CAMP GRABOUW INTO OU KAAPSE ROAD INTO MATN STREET INTO WORCESTER TO THE PLAIN IN GRABOUW AND RETURN ALONG THE SAME ROUTE. 847-ROOIDAKKE CAMP GRABOUW - GRABOUW ------FROM PARK STREET ROOIDAKKE CAMP GRABOUW INTO OU KAAPSE ROAD INTO MAIN STREET INTO WORCESTER TO THE PLAIN IN GRABOUW AND RETURN ALONG THE SAME ROUTE. F32-GRABOUW - GRABOUW ------VANAF SITE VIEW GRABOUW, REGS IN TEN BRINKSTRAAT, LINKS IN STANLEY SHUMASTRAAT, REGS BOSSTRAAT, LINKS IN GAFFLEYSTRAAT, REGS IN OU KAAPSEWEG, LINKS IN HOOFWEG, LINKS IN WORCESTERSTRAAT, REGS TOT OP DIE PLEIN GRABOUW EN TERUG OOR DIESELFDE ROETE. H71-GRABOUW - MQANDULI _____

FROM GRABOUW TAXI RANK, TURN LEFT TO MAIN ROAD AND THEN TURN LEFT TO N2 TO CALEDON, SWELLENDAM, RIVERSDAL, MOSSEL BAY, GEORGE, KNYSNA, PORT ELIZABETH, GRAHAMSTOWN, KING WILLIAMSTOWN TO R63 KOMGA, TURN LEFT TO N2 TO BUTTERWORTH, INDUTYWA THEN TURN RIGHT VIEDGESVILLE, ALONG UNKOWN ROAD TO MQANDULI AT TAXI RANK AND RETURN. GRABOUW - QUMBU _____ FROM GRABOUW VILLIERSDORP, ALONG WORCESTER TO N1, TOUWSRIVER, ALONG BEAUFORT WEST TO GRAAF REINET, CRADOCK, QUEENSTOWN, NGCOBO, MTATA, N2, QUMBU AND RETURN. F8-GRABOUW - SOMERSET WEST _____ FROM TAXI RANK IN GRABOUW, LEFT INTO WORCESTER STREET, INTO MAIN ROAD, RIGHT INTO OLD CAPE ROAD, LEFT INTO GAFFLEY ROAD, RIGHT INTO BOS STREET, LEFT INTO OLD CAPE ROAD, RIGHT ONTO N2, ALONG N2 TOWARDS SOMERSET WEST, RIGHT INTO VICTORIA STREET, LEFT INTO SARGEANT STREET, RIGHT INTO OAK STREET, LEFT INTO SPYKER STREET, RIGHT INTO DE BEERS LANE ТO SOMERSET WEST RAILWAY STATION, INTO VICTORIA STREET, RIGHT INTO MAIN ROAD TO SHOPRITE SOMERSET WEST AND RETURN ALONG THE SAME ROUTE SUBJECT TO THE CONDITION THAT PASSENGERS ARE ONLY DROPPED-OFF IN SOMERSET WEST AND NOT PICKED-UP. 844-BEVERLEY HILL CAMP GRABOUW - GRABOUW FROM MARINUS STREET GRABOUW INTO GAFFLEY STREET INTO OU KAAPSE ROAD INTO MAIN STREET INTO WORCESTER TO THE PLAIN IN GRABOUW AND RETURN ALONG THE SAME ROUTE. OP.8246656. (2) RANOSI MOLEFI SIMON MS ID NO 6410265760087. (3) DISTRICT: CALEDON. POSTAL ADDRESS: P.O. BOX 1230, GRABOUW, 7160. (4) ADDITIONAL AUTHORITY, PERMIT NO. 510338/10 FROM RANOSI MOLEFI SIMON MS (15 X PASSENGERS, DISTRICT: CALEDON). (5) 1 X 15 PASSENGERS. (6) THE CONVEYANCE OF TAXI PASSENGERS. (7) AUTHORITY: Permit No. 510338/10 627 GRABOUW - MOUNT FLETCHER ***** FROM TAXI RANK IN GRABOUW, INTO MAIN ROAD, LEFT INTO R321, ALONG R321 THROUGH VILLIERSDORP, ALONG R43, RIGHT INTO N1, ALONG N1 TO BEAUFORT WEST, RIGHT INTO R61 THROUGH GRAAFF-REINET, ALONG N9 MIDDLEBURG, ALONG R56 THROUGH STEYNSBURG, MOLTENO, DORDRECHT, INDWE, ELLIOT, UGIE, MACLEAR TO MOUNT FLETCHER AND RETURN ALONG THE SAME ROUTE. 964 GRABOUW - KHAYELITSHA FROM THE TAXI RANK AT THE PLAIN GRABOUW, INTO MAIN ROAD GRABOUW, ALONG MAIN ROAD UNTIL THE N2, RIGHT INTO THE N2 TO THE KHAYELITSHA OFF-RAMP, LEFT AT THE KHAYELITSHA OFF-RAMP TO TAXI RANK AT KHAYELITSHA AND RETURN ALONG THE SAME ROUTE. 949 GRABOUW - VILLIERSDORP ****** FROM TAXI RANK AT SHOPRITE GRABOUW, LEFT INTO MAIN ROAD, LEFT AT ELGIN STATION, INTO VYEBOOM ROAD, ALONG VYEBOOM ROAD TO TAXI RANK IN VILLIERSDORP AND RETURN ALONG THE SAME ROUTE. H71 GRABOUW - MQANDULI

***** FROM GRABOUW TAXI RANK, TURN LEFT TO MAIN ROAD AND THEN TURN LEFT TO N2 ΤÔ CALEDON, SWELLENDAM, RIVERSDAL, MOSSEL BAY, GEORGE, KNYSNA, PORT ELIZABETH, GRAHAMSTOWN, KING WILLIAMSTOWN TO R63 KOMGA, TURN LEFT TO N2 TO BUTTERWORTH, INDUTYWA THEN TURN RIGHT VIEDGESVILLE, ALONG UNKOWN ROAD TO MQANDULI AT TAXI RANK AND RETURN. 697 GRABOUW - PINEVIEW _____ VANAF TAXI STAANPLEK TE SHOPRITE GRABOUW, REGS IN HOOFWEG, LINKS IN OU KAAPSEWEG, LINKS IN GAFFLEYSTRAAT, REGS IN BOSSTRAAT, LINKS IN OU KAAPSEWEG, REGS IN STEENBRASWEG, REGS IN GRANNY SMITHSTRAAT, REGS IN PARKSTRAAT, LINKS IN OU KAAPSEWEG PINEVIEW EN TERUG OOR DIESELFDE ROETE. 698 GRABOUW - HERMANUS ------VANAF TAXI STAANPLEK TE SHOPRITE GRABOUW, LINKS IN HOOFWEG, REGS IN N2, REGS NA HELDERFONTEIN, REGS NA GLEN FRUIN PLAAS, LINKS NA KROMCO FABRIEK ΕN DE RUST PLAAS, TERUG NA N2, LINKS NA LEBANON, TERUG NA N2, LINKS NA HOUWHOEK, TERUG NA N2, LINKS NA BOTRIVIER, TERUG NA N2, LINKS NA HERMANUS PAD, LANGS HERMANUS PAD TOT BY HERMANUS EN TERUG OOR DIESELFDE ROETE. 699 GRABOUW - VILLIERSDORP _____ VANAF TAXI STAANPLEK TE SHOPRITE GRABOUW, LINKS IN HOOFWEG, LINKS IN NA ELGIN STASIE EN OAK VALLEY PLAAS, TERUG IN VILLIERSDORP PAD, REGS IN NA GLEN ELGIN PLAAS, REGS NA MARA PLAAS, LINKS NA EIKENHOF PLAAS, WEER IN VILLIERSDORP PAD NA VILLIERSDORP EN TERUG OOR DIESELFDE ROETE. 981 GRABOUW - KLEINMOND _____ FROM TAXI RANK IN GRABOUW, LEFT INTO WORCESTER STREET, LEFT INTO MAIN ROAD, ONTO N2, LEFT AT GRAVEL ROAD AT BOTRIVER (R43), RIGHT INTO R44, ALONG R44 TO MAIN ROAD KLEINMOND, RIGHT INTO FYNBOS STREET TO SQUATTER CAMP AT KLEINMOND AND RETURN ALONG THE SAME ROUTE. 700 GRABOUW - VILJOENSHOOPPAD ------VANAF TAXI STAANPLEK TE SHOPRITE GRABOUW, LINKS IN HOOFSTRAAT, REGS IN PALMIETRIVIER PLAAS, LINKS IN N2, REGS IN VILJOENSHOOP PAD, REGS IN LORRAINE PLAAS, LINKS IN SHERWOOD PLAAS, REGS IN MARDALE PLAAS, LINKS IN WENKEM, LINKS IN FRUIT DESPATCH, LINKS IN NORHAM PLAAS, LINKS IN VALLEY GREEN PLAAS, REGS IN MORESON PLAAS, LINKS IN MERRYELS PLAAS, LINKS IN ERICA PLAAS, REGS IN SONOP PLAAS, LINKS IN HELPMEKAAR PLAAS, LINKS IN FINE PLAAS, LINKS IN REST-ON-WOLD PLAAS, REGS IN BEA BURN PLAAS, AULDEARN PLAAS, LINKS IN WATERBLOM PLAAS, LINKS IN ROSENHOF PLAAS, CULEMBORG EN BERG EN DAL PLASE, TERUG NA ROSENHOF, LINKS IN SPIOENKOP PLAAS, LINKS IN CANNINGCROFT PLAAS, LINKS IN SUNRIDGE PLAAS, LINKS IN WITERSET PLAAS, REGS IN BREEVLEI PLASE REGS IN TEXEL PLAAS, TERUG NA BREEVLEI PLAAS, REGS IN BOEMERANG, TERUG NA SPIOENKOP PLAAS, LINKS IN LORRAINE PLAAS EN WAPADSKLOOF PLAAS, TERUG NA SPIOENKOP PLAAS, LINKS NA NIEMANDSRIVIER PLAAS EN PROTEA PLAAS, TERUG NA SPIOENKOP PLAAS, LINKS NA MATSI MAJURI PLAAS, LINKS NA KRABBEFONTEIN PLAAS, LINKS NA MONTEITH PLAAS, REGS NA GEELBEKSVLEI PLAAS ΕN TERUG NA MORESON PLAAS, LINKS NA PENTLANDS EN ARIESKRAAL PLASE, REGS NA

JUTLAND PLAAS, LINKS NA ARUMDALE PLAAS, LINKS NA KENTUCKY PLAAS EN TERUG NA LORRAINE PLAAS (HUXTER), LINKS NA DENNEGEUR PLAAS, LINKS NA FLIGHT FARM, LINKS NA DENNEGEURSKOOL, REGS NA APPLETHWAITE PLAAS, LINKS NA REMHOOGTE PLAAS, LINKS NA EBENAESER PLAAS, REGS NA ELDORADO PLAAS, REGS NA ONDER MISPAH PLAAS, LINKS NA MON DESIR PLAAS, LINKS NA OCEANIC PLAAS EN PANORAMA, LINKS NA BO-MISPAH, LINKS NA GELUKWAARTS PLAAS VILJOENSHOOP PAD EN TERUG OOR DIESELFDE ROETE 844 BEVERLEY HILLKAMP GRABOUW - GRABOUW -----VANAF MARINUSSTRAAT GRABOUW, IN GAFFLEYSTRAAT, IN OU KAAPSEWEG, IN HOOFSTRAAT, IN WORCESTERSTRAAT NA DIE PLEIN GRABOUW EN TERUG OOR DIESELFDE ROETE. F8 GRABOUW - SOMERSET WEST _____ FROM TAXI RANK IN GRABOUW, LEFT INTO WORCESTER STREET, INTO MAIN ROAD, RIGHT INTO OLD CAPE ROAD, LEFT INTO GAFFLEY ROAD, RIGHT INTO BOS STREET, LEFT INTO OLD CAPE ROAD, RIGHT ONTO N2, ALONG N2 TOWARDS SOMERSET WEST, RIGHT INTO VICTORIA STREET, LEFT INTO SARGEANT STREET, RIGHT INTO OAK STREET, LEFT INTO SPYKER STREET, RIGHT INTO DE BEERS LANE TO SOMERSET WEST RAILWAY STATION, INTO VICTORIA STREET, RIGHT INTO MAIN ROAD TO SHOPRITE SOMERSET WEST AND RETURN ALONG THE SAME ROUTE SUBJECT TO THE CONDITION THAT PASSENGERS ARE ONLY DROPPED-OFF IN SOMERSET WEST AND NOT PICKED-UP. F32 GRABOUW - GRABOUW _____ VANAF SITE VIEW GRABOUW, REGS IN TEN BRINKSTRAAT, LINKS IN STANLEY SHUMASTRAAT, REGS BOSSTRAAT, LINKS IN GAFFLEYSTRAAT, REGS IN OU KAAPSEWEG, LINKS IN HOOFWEG, LINKS IN WORCESTERSTRAAT, REGS TOT OP DIE PLEIN GRABOUW EN TERUG OOR DIESELFDE ROETE. D92-GRABOUW - CALEDON _____ FROM TAXI RANK ON THE PLAIN GRABOUW, LEFT INTO WORCESTER STREET, LEFT INTO MAIN ROAD, ALONG MAIN ROAD, LEFT ONTO N2, ALONG N2 TO CALEDON, RIGHT INTO HOOP STREET TURN-OFF, ALONG HOOP STREET TO POST OFFICE IN HOOP STREET CALEDON AND RETURN ALONG THE SAME ROUTE. GRABOUW - QUMBU _____ FROM GRABOUW VILLIERSDORP, ALONG WORCESTER TO N1, TOUWSRIVER ALONG BEAUFORT WEST TO GRAAF REINET, CRADOCK, QUEENSTOWN, NGCOBO, MTATA, N2, QUMBU AND RETURN. OP.8246657. (2) MTSITSHA XOLANI X ID NO 8001055722086. (3) DISTRICT: BELLVILLE. POSTAL ADDRESS: 25801 MTOBI STREET, WALLACEDENE, KRAAIFONTEIN, 7570. (4) NEW APPLICATION. (5) 1 X 16 PASSENGERS. (6) THE CONVEYANCE OF OTHER. (7) AUTHORITY: CHARTER SERVICE FROM PICK UP POINTS SITUATED WITHIN A RADIUS OF 35 KM FROM PLACE OF BUSINESS SITUATED AT NO 28501 MTOMBI STREET, WALLACENDENE, KRAAIFONTEIN ТО

No. 35418 247

POINTS WITHIN THE R.S.A AND RETURN.

OP.8246658. (2) MENTOR DAVID ANDREW DA ID NO 7007295246084. (3) DISTRICT: WYNBERG. POSTAL ADDRESS: 266 2ND AVENUE, GRASSY PARK, GRASSY PARK, 7945. (4) NEW APPLICATION. (5) 1 X 10 PASSENGERS. (6) THE CONVEYANCE OF OTHER. (7) AUTHORITY: SCHOLAR SERVICE _____ FROM PLACE OF BUSINESS SITUATED AT 266 2ND AVENUE GRASSY PARK WITH A 35 KΜ RADIUS TO FAIRVIEW PRIMARY, SOUTH PENINSULA HIGH SCHOOL AND RETURN. TIMETABLE MORNING 06H30 - 08H30 AM AFTERNOON 12H30 - 16H00 PM OP.8246673. (2) MAPUKATA SABELO S ID NO 8206235683088. (3) DISTRICT: WYNBERG. POSTAL ADDRESS: A 54427 DYAKALASHE STREET, KUYASA, KHAYELITSHA, 7784. (4) NEW APPLICATION. (5) 1 X 14 PASSENGERS. (6) THE CONVEYANCE OF OTHER. (7) AUTHORITY: CHARTER SERVICE _____ FROM PICK UP POINTS WITHIN A RADIUS OF 50KM FROM PLACE OF BUSINESS SITUATED AT A54427 KUYASA, KHAYELITSHA TO POINTS WITHIN THE R.S.A AND RETURN. OP.8246675. (2) AHMAD SAJJAD S ID NO 6909305814085. (3) DISTRICT: TULBAGH. POSTAL ADDRESS: BEACH ROAD, MUIZENBERG, 7945. (4) NEW APPLICATION. (5) 1 X 7 PASSENGERS. (6) THE CONVEYANCE OF OTHER. (7) AUTHORITY: CHARTER SERVICE _ _ _ _ _ _ _ _ _ _ _ _ _ _ _ _ . FROM PLACE OF BUSINESS AT 107 FISHERMAN VILLAGE, BEACH ROAD, MUIZENBERG WITHIN PICK UP POINTS WITHIN A 100 KM RADIUS TO POINTS WITHIN THE RSA AND RETURN. OP.8246680. (2) MB ENGELMAN MB ID NO 6310065267186. (3) DISTRICT: SOMERSET WEST. POSTAL ADDRESS: 49 ADAMTAS ROAD, SOMERSET WEST, SOMERSET WEST, 7130. (4) NEW APPLICATION. (5) 1 X 5 PASSENGERS. (6) THE CONVEYANCE OF OTHER. (7) AUTHORITY: TOURIST SERVICE -----FROM PICK UP POINTS WITHIN A RADIUS OF 50KM FROM PLACE OF BUSINESS SITUATED AT 49 ADAMTAS, SOMERSET WEST TO POINTS WITHIN THE R.S.A AND RETURN. OP.8246681. (2) ABRAHAMS BONITA B ID NO 6310080195081. (3) DISTRICT: WYNBERG. POSTAL ADDRESS: 23 EDWARD ROAD, OTTERY, 7800. (4) NEW APPLICATION. (5) 1 X 4 PASSENGERS. (6) THE CONVEYANCE OF OTHER. (7) AUTHORITY: CHARTER SERVICE _____ WITHIN A PICK UP RADIUS OF 35KM FROM PLACE OF BUISNESS AT 23 EDWARD ROAD, OTTERY TO POINTS WITHIN THE RSA AND RETURN. OP.8246692. (2) NOR ABDIRASHID BARKADLE AB ID NO 6401016591186. (3)

DISTRICT: CAPE TOWN. POSTAL ADDRESS: 15 FENTON ROAD, SALT RIVER, SALT RIVER, 7925. (4) AMENDMENT OF TIMETABLES, PERMIT NO. 1804157/1 FROM NOR

ABDIRASHID BARKADLE AB (7 X PASSENGERS, DISTRICT: CAPE TOWN). (5) 1 X 7 PASSENGERS. (6) THE CONVEYANCE OF OTHER. (7) AUTHORITY: Permit No. 1804157/1 METERED SEDAN TAXI PASSENGERS _____ FROM PICK UP POINTS WITHIN A RADIUS 30KM FROM PLACE OF BUSINESS SITUATED ΑТ 15 FENTON ROAD, SALT RIVER TO POINTS WITHIN A 300KM AND RETURN. TARIFF: _____ START (FLAG FALL).....R2,00 FOR EACH KILOMETRE.....R10, 00 WAITING TIME: FOR EVERY HOUR WAITING TIMER48,00 (ONLY TO BE CHARGED WHEN THE HIRER REQUEST THE TAXI TO WAIT) LUGGAGE: FOR THE FIRST 25 KILOGRAMSNO CHARGE THE FOLLOWING CONDITIONS ARE IMPOSED ON THIS METERED TAXI OPERATING LICENCE IN TERMS OF SECTION 57(5) OF THE NLTA _____ (A) THAT NO PASSENGERS ARE PICKED UP AT ANY MUNICIPAL RANK EXCEPT FOR THE RANK(S) SPECIFIED ON THE OPERATING LICENSE. (B) THE HOLDER OF THIS LICENCE IS PROHIBITED FROM ENTERING INTO ANY AGREEMENT WHEREBY ANOTHER PARTY IS PERMITTED TO UNDERTAKE ROAD TRANSPORTATION FOR OWN GAIN UNDER AUTHORITY OF THIS LICENCE. (C) THE AUTHORITY IS REVIEWABLE AT ANY TIME. (D) THE FARE SHALL BE CALCULATED FROM THE TIME THE PASSENGERS ENTERS THE TAXI. NO CHARGE SHALL BE MADE FROM THE PASSENGER'S DESTINATION BACK TO THE RANK OR DEPOT. (E) THE SCALE OF CHARGES SHALL BE DISPLAYED ON BOTH BACK DOORS OF THE VEHICLE. (F) THERE MUST AT ALL TIMES BE A SEALED METER IN THE VEHICLE (G) REGARDLESS OF THE NUMBER OF PASSENGERS CARRIED, THE FARE AS DETERMINED BY THE METER WILL BE APPLIED. (H) ANY PARTICULAR JOURNEY MAY BE OPERATED AT A FARE NOT DETERMINED BY THE METER IF THE FARE FOR THAT JOURNEY HAS BEEN AGREED UPON BEFORE THE JOURNEY BEGINS, BUT THE METER MUST BE KEPT RUNNING FOR THE INFORMATION OF PASSENGERS. (I) THAT THE SERVICE AUTHORIZED BY THE OPERATING LICENCE IS PROVIDED ON A DAILY BASIS. WHERE THE VEHICLE IS INOPERATIVE FOR A PERIOD OF MORE THAN A WEEK, THE ONUS IS ON THE OPERATOR TO INFORM THE REGULATORY ENTITY AND THE OFFICE OF THE PROVINCIAL TRANSPORT REGISTRAR OF SUCH INACTIVITY. (J) THAT THE SERVICE AUTHORIZED BY THE OPERATING LICENCE IS PROVIDED WITH А VEHICLE THAT IS AT ALL TIMES COMPLIANT WITH THE CONDITIONS OF THE NATIONAL ROAD TRAFFIC ACT (93 OF 1996) AND THE NATIONAL LAND TRANSPORT ACT (ACT 5 OF 2009). (K) THAT THE SERVICE AUTHORIZED BY THE OPERATING LICENCES IS AT ALL TIMES PROVIDED IN A MANNER THAT IS SAFE FOR PASSENGERS AND THAT PASSENGERS ARE AT ALL TIMES TREATED WITH RESPECT AND DIGNITY.

(L) THAT THE OPERATING LICENCE ONLY BE USED IN RESPECT OF THE VEHICLE

SPECIFIED THEREIN.

- (M) THE OPERATOR MUST ENSURE THAT THE DRIVER OF THE VEHICLE SPECIFIED IN THE OPERATING LICENCE IS PROPERLY LICENCED AND HOLD THE REQUIRED PROFESSIONAL DRIVING PERMIT (PRDP).
- (N) THAT THE OPERATOR AND HIS OR HER AUTHORISED EMPLOYEE ALWAYS MAINTAIN GOOD RELATIONS WITH THE GOVERNMENT DEPARTMENTS.
- (O) THE OPERATOR OR HIS OR HER AUTHORISED EMPLOYEES MAY NOT THREATEN OR INTIMIDATE ANY PERSON OR FELLOW OPERATORS.
- (P) WHERE THE OPERATOR OR HIS OR HER AUTHORISED EMPLOYEES IS INVOLVED IN VIOLENT CONFRONTATIONS, THE OPERATING LICENCE WILL BE SUMMARILY CANCELLED USING THE PROVISIONS OF SECTION 79 OF THE NLTA.
- (Q) THE OPERATOR AND HIS OR HER AUTHORISED EMPLOYEES MAY NOT DISRUPT ANY GOVERNMENT MEETINGS.
- (R) IF THE OPERATING LICENCE SPECIFIES AN AREA FOR PICKING UP PASSENGERS SUCH A VEHICLE MAY:

LEAVE THE AREA OR ZONE DESCRIBED IN THE OPERATING LICENCE IF, ON

RETURN JOURNEY, IT IS TO CARRY THE SAME PASSENGERS THAT IT CARRIES ON

THE OUTWARD JOURNEY OR IF THE VEHICLE IS TO RETURN TO THAT AREA EMPTY; AND PICK UP PASSENGERS OUTSIDE THAT AREA OR ZONE IF THE FARE IS PRE-BOOKED AND THE PASSENGERS WILL RETURN TO SUCH AREA. GENERIC CONDITIONS

THE

(A) A DUPLICATE ORIGINAL OPERATING LICENCE MARKED "FOR THE FILE" HAS BEEN ISSUED FOR THE SAME VEHICLE. THE SERIAL NUMBER OF THIS FACE VALUE DOCUMENT IS 3442936. THIS DUPLICATE DOCUMENT MUST BE KEPT IN A SAFE PLACE BY THE OPERATOR (NOT IN THE VEHICLE) AND CANNOT BE USED TO PROVIDE ANY FORM OF PUBLIC TRANSPORT SERVICE.

(B) WHERE THE ORIGINAL OPERATING LICENCE "MARKED FOR THE VEHICLE" IS LOST OR DAMAGED, THE HOLDER MUST IMMEDIATELY APPLY FOR A DUPLICATE OPERATING

LICENCE. THE DUPLICATE ORIGINAL OPERATING LICENCE MARKED "FOR THE FILE" MAY HOWEVER BE USED BY THE OPERATOR DURING COURT CASES TO SHOW THAT THE VEHICLE IS LINKED TO A VALID OPERATING LICENCE.

(C) WHERE THE DUPLICATE ORIGINAL OPERATING LICENCE MARKED "FOR THE FILE" IS

USED TO PROVIDE A PUBLIC TRANSPORT SERVICE WITH A VEHICLE NOT SPECIFIED

THEREIN (DIFFERENT REGISTRATION, CHASSIS OR ENGINE NUMBER), THE OPERATING LICENCE WILL BE SUMMARILY WITHDRAWN USING THE PROVISIONS OF SECTION 79 OF THE NATIONAL LAND TRANSPORT ACT (ACT NO.5 OF 2009). IN SUCH CASES, THE OPERATOR WILL HAVE TO SURRENDER BOTH ORIGINAL OPERATING

LICENCES AS WELL AS DISTINGUISHING MARKS RELATING TO THE SERVICE. (D) THE VEHICLE SPECIFIED IN THIS OPERATING LICENCE MUST EITHER BE

REGISTERED IN THE NAME OF THE OPERATING LICENCE HOLDER OR THE HOLDER MUST BE REGISTERED AS THE OPERATOR OF THAT VEHICLE IN TERMS OF A VEHICLE LEASE AGREEMENT. WHERE SUCH A LEASE AGREEMENT IS TERMINATED PREMATURELY THE OPERATING LICENCE WILL BE SUSPENDED UNTIL A NEW VEHICLE

IS PROCURED OR UNTIL A NEW LEASE AGREEMENT IS ENTERED INTO. SPECIAL CONDITIONS FOR BASE OPERATING LICENCE HOLDERS (CITY OF CAPE TOWN)

- 1. THE USE OF ANY RANK IN THE CITY OF CAPE TOWN IS PROHIBITED.
- 2. THE VEHICLE MAY NOT USE THE RANKS IN THE WATERFRONT.
- 3. THE OPERATOR IS REQUIRED TO SUBMIT HIS LOGBOOK ON A 3 MONTHLY BASIS AS PROOF OF CONTINUOUS OPERATION.

4. THE SERVICE AUTHORISED BY THE OPERATING LICENCE MUST COMMENCE WITHIN 90 DAYS FROM THE ISSUE DATE OF THE OPERATING LICENCE AMENDMENT OF TIMETABLE _____ METERED TAXI _____ FROM PICK UP POINTS WITHIN A RADIUS OF 30KM FROM PLACE OF BUSINESS SITUATED AT 15 FENTON ROAD, SALT RIVER TO POINTS WITHIN THE 300KM AND RETURN. TIME TABLE -----TARIFF _____ FOR EACH KILOMETRE......R15, 00 WAITING TIME: FOR EVERY HOUR WAITING TIMER60,00 (ONLY TO BE CHARGED WHEN THE HIRER REQUEST THE TAXI TO WAIT) LUGGAGE: FOR THE FIRST 25 KILOGRAMSNO CHARGE OP.8246697. (2) VOYI Z Z ID NO 7202126080089. (3) DISTRICT: WYNBERG. POSTAL ADDRESS: Q180, SITE B, KHAYELITSHA, 7800. (4) NEW APPLICATION. (5) 1 X 14 PASSENGERS. (6) THE CONVEYANCE OF OTHER. (7) AUTHORITY: CHARTER SERVICE _____ FROM PICK UP POINTS WITHIN A RADIUS OF 50KM FROM PLACE OF BUSINESS SITUATED AT 9180 SITE B, KHAYELITSHA TO POINTS WITHIN THE R.S.A AND RETURN ALONG THE ASME ROUTE. OP.8246703. (2) MAVUSO FUNDILE VICTOR FV ID NO 6201017055086. (3) DISTRICT: KUILSRIVIER. POSTAL ADDRESS: NO 1 10 CHURCH STREET, MFULENI, 7100. (4) NEW APPLICATION. (5) 1 X 16 PASSENGERS. (6) THE CONVEYANCE OF TAXI PASSENGERS. (7) AUTHORITY: 37.MFULENI - BLACKHEATH _____ FROM TAXI RANK AT MAIN ROAD MFULENI, LEFT INTO EERSTE RIVER ROAD, RIGHT AFTER 4-WAY STOP INTO BUTSKOP ROAD, LEFT INTO RANGE ROAD TO BLACKHEATH RAILWAY STATION BLACKHEATH AND RETURN ALONG THE SAME ROUTE. 407.MFULENI - KHAYELITSHA _____ FROM TAXI RANK AT MAIN ROAD MFULENI, RIGHT INTO EERSTE RIVER WAY, RIGHT INTO SPINE ROAD, RIGHT INTO LANSDOWNE ROAD, INTO TAXI RANK AT SITE C KHAYELITSHA AND RETURN ALONG THE SAME ROUTE. 435.MFULENI - EERSTE RIVER _____ FROM TAXI RANK IN MAIN ROAD MFULENI, RIGHT INTO EERSTE RIVER ROAD, LEFT INTO FOREST DRIVE, RIGHT INTO R102, LEFT INTO RYNEVELD ROAD TO EERSTE RIVER RAILWAY STATION EERSTE RIVER AND RETURN ALONG THE SAME OP.8246710. (2) FOURIE SEBASTION BRANTON SB ID NO 8007185162085. (3) DISTRICT: STRAND. POSTAL ADDRESS: MACASSAR, 7784. (4) NEW APPLICATION. (5) 1 X 16 PASSENGERS. (6) THE CONVEYANCE OF OTHER. (7) AUTHORITY: CHARTER SERVICE _____

FROM PICK UP POINTS SITUATED WITHIN A RADIUS OF 35KM FROM PLACE OF BUSINESS SITUATED AT NO 14 DUIKER STREET, MACASSAR TO POINTS WITHIN THE RSA AND RETURN. OP.8246711. (2) FRAZENBURG WINSTON W ID NO 5911075058084. (3) DISTRICT: WYNBERG. POSTAL ADDRESS: EASTRIDGE MITCHELL'S PLAIN, 7785. (4) NEW APPLICATION. (5) 1 X 16 PASSENGERS. (6) THE CONVEYANCE OF OTHER. (7) AUTHORITY: CHARTER SERVICE _____ FROM PICK UP POINTS SITUATED WITHIN A RADIUS OF 35KM FROM PLACE OF BUSINESS SITUATED AT 7 BONTEBOK CRESCENT, EASTRIDGE TO POINTS WITHIN THE RSA AND RETURN. OP.8246713. (2) MOLWANA MARTIN ZINGISILE MZ ID NO 6906016042089. (3) DISTRICT: BELLVILLE. POSTAL ADDRESS: 157 SIKELELA STREET, KALKFONTEIN, KUILSRIVIER, 7580. (4) NEW APPLICATION. (5) 1 X 15 PASSENGERS. (6) THE CONVEYANCE OF TAXI PASSENGERS. (7) AUTHORITY: 2.BELLVILLE - NYANGA _____ FROM TAXI RANK AT BELLVILLE, RIGHT INTO CHARL MALAN STREET, RIGHT INTO BELRAIL ROAD, RIGHT INTO MODDERDAM ROAD, LEFT INTO BORCHARDS QUARRY ROAD, RIGHT INTO NY 108, LEFT INTO OWEN ROAD, LEFT INTO MILLERS ROAD, RIGHT INTO ZWELITSHA DRIVE, RIGHT INTO SITHANDATHU ROAD TO NYANGA TAXI RANK AND RETURN ALONG THE SAME ROUTE. 401.NYANGA - PAROW FROM TAXI RANK AT NYANGA TERMINUS, RIGHT INTO EMMS DRIVE, RIGHT INTO TERMINUS ROAD, LEFT INTO NTLANGANISO ROAD, INTO BORCHARDS QUARRY ROAD, RIGHT INTO MODDERDAM ROAD, LEFT INTO 35TH AVE, INTO JAN VAN RIEBEECK DRIVE, RIGHT INTO VOORTREKKER ROAD, RIGHT INTO STENBRAS STREET, LEFT INTO CLOETE STREET INTO PAROW TAXI TERMINUS PAROW AND RETURN ALONG THE SAME ROUTE. 402.NYANGA - ELSIES RIVER _____ FROM TAXI RANK AT NYANGA TERMINUS, RIGHT INTO EMMS DRIVE, RIGHT INTO TERMINUS ROAD, LEFT INTO NTLANGANISO ROAD, INTO BORCHARDS QUARRY ROAD, RIGHT INTO MODDERDAM ROAD, LEFT INTO 35TH AVE, INTO JAN VAN RIEBEECK DRIVE, LEFT INTO EPPING AVE, RIGHT INTO 21ST STREET, RIGHT INTO 16TH STREET, LEFT INTO CONSANI ROAD, INTO TAXI TERMINUS AT ELSIES RIVER AND RETURN ALONG THE SAME ROUTE. 1.BELLVILLE - DURBANVILLE _____ FROM TAXI RANK AT BELLVILLE, LEFT INTO STATION ROAD, RIGHT INTO DURBAN ROAD WHICH BECOMES WILLIE VAN SCHOOR ROAD, LEFT INTO BILL BEZUIDENHOUT ROAD, RIGHT INTO TYGER VALLEY CENTRE, RIGHT INTO OLD OAK ROAD, LEFT INTO DURBANVILLE ROAD, RIGHT INTO WELLINGTON ROAD, LEFT INTO NEW STREET, RIGHT INTO DURBANVILLE TAXI RANK AND RETURN ALONG THE SAME ROUTE. 175.BELLVILLE - EVERSDAL

VANAF TAXI STAANPLEK TE BELLVILLE, IN CHARL MALANSTRAAT, REGS IN VOORTREKKERWEG, LINKS MET OU PAARLWEG, LINKS IN BILL BEZUIDENHOUT RYLAAN, REGS IN SUIKERBOSSIESTRAAT, LINKS IN OLD OAKWEG, REGS IN PANORAMAWEG, LINKS IN MOUNTAINVIEW, REGS IN EDELWEISSTRAAT, REGS IN KENDALWEG, REGS IN SONDAL OOR EVERSDALWEG IN MOPANIESTRAAT, LINKS IN BETHANIESTRAAT, REGS IN VYEBOOMSTRAAT EVERSDAL EN TERUG SOOS VOLG: REGS IN HEBRONSTRAAT, OOR EVERSDALWEG, IN CHANTELEUR OOR MOUNTAINVIEW IN PANORAMAWEG, OOR OLD OAKWEG, IN SONNEBLOMSTRAAT, LINKS IN BILL BEZUIDENHOUT RYLAAN, REGS IN OU PAARLWEG, REGS IN VOORTREKKERWEG, LINKS IN CHARL MALANSTRAAT NA STAANPLEK TE BELLVILLE SPOORWEGSTASIE. 601.BELLVILLE - WELGEMOED _____ FROM TAXI RANK AT BELLVILLE, INTO STATION ROAD, RIGHT INTO DURBAN ROAD, LEFT INTO A J WEST ROAD, LEFT INTO MARKET STREET, RIGHT INTO LANDROS STREET, LEFT INTO VOORTREKKER ROAD, RIGHT INTO LINCOLN AVE, LEFT INTO FRANS CONRADIE DRIVE, RIGHT INTO MIKE PIENAAR DRIVE, LEFT AT KARL BREMER TO DROP-OFF AND PICK-UP, LEFT INTO MIKE PIENAAR, INTO JIP DE JAGER DRIVE, RIGHT INTO VAN RIEBEECKHOF ROAD TO WELGEDACHT WELGEMOED TO DROP-OFF AND PICK-UP ONLY AND RETURN ALONG THE SAME ROUTE. 602.BELLVILLE - WELGEMOED _____ FROM TAXI RANK AT BELLVILLE, INTO STATION ROAD, RIGHT INTO DURBAN ROAD, LEFT INTO A J WEST ROAD, LEFT INTO MARKET STREET, RIGHT INTO LANDROS STREET, LEFT INTO VOORTREKKER ROAD, RIGHT INTO LINCOLN AVE, LEFT INTO HENDRIK VERVOED ROAD, RIGHT INTO JIP DE JAGER DRIVE, RIGHT INTO VAN RIEBEECKHOF ROAD TO WELGEDACHT WELGEMOED TO DROP-OFF AND PICK-UP ONLY AND RETURN ALONG THE SAME ROUTE. F77.BELLVILLE - MITCHELLS PLAIN _____ FROM TAXI RANK IN BELLVILLE, INTO CHARL MALAN STREET, RIGHT INTO VOORTREKKER ROAD, RIGHT INTO R300, ALONG R300, LEFT INTO AZ BERMAN ROAD, RIGHT INTO IMPERIAL ROAD, RIGHT INTO FIRST AVENUE TO MITCHELLS PLAIN TAXI RANK MITCHELLS PLAIN AND RETURN ALONG THE SAME ROUTE. H57.BELLVILLE - WORCESTER _____ VANAF HUURMOTORSTAANPLEK TE BELLVILLE, LINKS IN CHARL MALANSTRAAT REGS IN VOORTREKKERSTRAAT, LINKS IN R300, KUILSRIVIER SNELWEG REGS N1 VERBY PAARL TOT BY EERSTE ROBOT BY WORCESTER WAAR REGS GEDRAAI WORD IN BRANDWAGHTWEG, LANGS RABIELAAN, LINKS IN TULBAGHSTRAAT TOT BY HUURMOTORSTAANPLEK TE HOEK VAN BARING & TULBAGHSTRATE TE WORCESTER EN TERUG OOR DIESELFDE ROETE. P54.BELLVILLE - CAPE GATE MALL _____ FROM BELLVILLE PUBLIC TRANSPORT INTERCHANGE, RIGHT INTO CHARL MALAN LEFT VOORTREKKER RIGHT INTO DURBAN ROAD, RIGHT INTO N1, LEFT INTO OKAVANGO ROAD, RIGHT INTO CAPE GATE CENTRE AND RETURN ALONG THE SAME ROUTE. P55.BELLVILLE - TYGERVALLEY MALL VIA TYGER WATERFRONT _____ FROM BELLVILLE PUBLIC TRANSPORT INTERCHANGE, LEFT INTO BELLRAIL ROAD, RIGHT INTO CHARL MALAN, LEFT VOORTREKKER ROAD, RIGHT INTO DURBAN ROAD, LEFT INTO BILL BEZUIDENHOUT, FRANS CONRADIE, (DROP OFF ONLY AT WOODBRIDGE SHOPPING

CENTRE AND TYGER WATERFRONT AREA, RIGHT INTO TYGER VALLEY MALL AND RETURN ALONG THE SAME ROUTE. OP.8246715. (2) KHALIF MOHAMED M ID NO 6706067002085. (3) DISTRICT: TULBAGH. POSTAL ADDRESS: 6 KORT STREET, MONTANA, WOLSELEY, 6830. (4) NEW APPLICATION. (5) 1 X 36 PASSENGERS. (6) THE CONVEYANCE OF OTHER. (7) AUTHORITY: CHARTER SERVICE _____ FROM PLACE OF BUSINESS AT NO 6 KORT STREET, MONTANA, WOLSELEY WITHIN A 35 KM RADIUS TO POINTS WITHIN THE RSA AND RETURN. OP.8246717. (2) NONKELELA THEMBILE CHRISTOPHER TC ID NO 5907115330087. (3) DISTRICT: WYNBERG. POSTAL ADDRESS: 350 BESTER HOMES, NEW CROSS ROADS, 7750. (4) NEW APPLICATION. (5) 1 X 13 PASSENGERS. (6) THE CONVEYANCE OF OTHER. (7) AUTHORITY: CHARTER SERVICE _____ FROM PICK UP POINTS SITUATED WITHIN A RADIUS OF 30KM FROM PLACE OF BUSINESS SITUATED AT 350 BESTER HOMES, CROSS ROADS TO POINTS WITHIN THE R.S.A AND RETURN. SCHOLARS SERVICE _____ PICK UP KHAYELITSHA, CROSS ROADS, VIA GUGULETHU, NYANGA, LANGA, ONTO THE N2 TO HOLY CROSS PRIMARY SCHOOL IN ZONNEBLOEM AND RETURN. TIME TABLE _____ MORNING:05H45 - 07H30 AFTERNOON: 14H00 - 16H00 STAFF SERVICE WORKER TRANSPORT DEPARTING MC DONALDS GREEN POINT VIA LANGA, GUGULETHU, NYANGA, PHILLIPI, DELFT AND KHAYELITSHA. TIME TABLE _____ PICK UP : 23H00 DROP OFF: 03H00 OP.8246718. (2) MTHIYWA T ID NO 8005106191084. (3) DISTRICT: HERMANUS. POSTAL ADDRESS: NO 6 HTRE, KWASA-KWASA CAMP, ZWELIHLE, 6522. (4) NEW APPLICATION. (5) 1 X 15 PASSENGERS. (6) THE CONVEYANCE OF OTHER. (7) AUTHORITY: CHARTER SERVICE _____ FROM PICK UP POINTS SITUATED WITHIN A RADIUS OF 30KM FROM PLACE OF BUSINESS SITUATED AT HRTE NO. 6 KWASA KWASA CAMPE, HERMANUS TO POINTS WITHIN THE R.S.A AND RETURN. STAFF SERVICE _____ TRANSPORT WORKERS FROM THE SHELL LODGES T/A GUEST LODGE TO KWASA-KWASA CAMPE HERMANUS. TIME TABLE _____ MORNING: 05H00 - 06H00 AFTERNOON: 14H00 - 1600 AND THEN 18H00 - 19H00

OP.8246719. (2) BELINDA DE BEER B ID NO 6412140074080. (3) DISTRICT: CAPE TOWN. POSTAL ADDRESS: 85 SPARROW CRESCENT, TABLE VIEW, TABLE VIEW, 7441. (4) NEW APPLICATION. (5) 1 X 20 PASSENGERS. (6) THE CONVEYANCE OF OTHER. (7) AUTHORITY: CHARTERSERVICE _____ FROM PICK UP POINTS WITHIN 20KM FROM PLACE OF BUSINESS SITUATED AT 85 SPARROW CRESCENT , TABLE VIEW TO POINTS WITHIN THE R.S.A AND RETURN ON THE SAME ROUTE. SCHOLARS SERVICE _____ FROM THEIR HOMES IN TABLE VIEW TO THEIR SCHOOLS, WESTRIDING PRIMARY, TABLE VIEW HIGH, TABLE VIEW PRIMARY AND RETURN. TIME TABLE _____ MORNING PICK UP: 06H00 DROP OFF: 07H55 AFTERNOON : 12H00 : 12H30 : 13H00 : 13H45 : 14H00 : 15H00 : 15H30 : 16H00 : 16H00 : 17H00 OP.8246725. (2) JONKERS SIMON CLIVE SC ID NO 7207055020089. (3) DISTRICT: MALMESBURY. POSTAL ADDRESS: WIELE WAAL STRAAT 30, ROBINVALE, ATLANTIS, 7349. (4) NEW APPLICATION. (5) 1 X 22 PASSENGERS. (6) THE CONVEYANCE OF OTHER. (7) AUTHORITY: STAFF SERVICE _____ 1. CONVEYANCE OF STAFF IN THE EMPLOYMENT OF SWARTLAND EXPORT DIVISION FROM ATLANTIS TO MAITLAND COL TIMBERS AND RETURN. 2. CONVEYANCE OF STAFF IN THE EMPLOYMENT OF SWARTLAND EXPORT DIVISION FROM ATLANTIS TO MOORRESSBURG AND RETURN. 3. VANAF SWARTLAND IN CHARL UYS LAAN SLUIT AAN BY OU MAMRE DARLINGWEG, REGS IN HOOFWEG DARLING OOR TREINSPOOR IN WOONGEBIED VAN DARLING, LINKS IN DURBANWEG DARLING EN TERUG OOR DIESELFDE ROETE. TIMETABLE _____ ATLANTIS - DARLING 06H00 - 07H00 PICK UP DARLING - ATLANTIS 17H00 - 21H00 DROP OFF ATLANTIS - MOORREESBURG 06H00 - 07H00 PICK UP MOORREESBURG - ATLANTIS 17H00 - 21H00 DROP OFF ATLANTIS - MAITLAND 06H00 - 07H00 PICK UP MAITLAND - ATLANTIS 17H00 - 21H00 DROP OF MAITLAND - ATLANTIS 17H00 - 21H00 DROP OFF OP.8246735. (2) KARRIEM YAGHA Y ID NO 7702145234088. (3) DISTRICT: WYNBERG. POSTAL ADDRESS: SEARIDGE PARK, MITCHELL'S PLAIN, MITCHELL'S PLAIN, 7785. (4) NEW APPL (LATE REN)NLTIS). (5) 1 X 4 PASSENGERS. (6) THE CONVEYANCE OF OTHER. (7) AUTHORITY: METER-TAXI _____ FROM PICK UP RADIUS OF 20KILOMETERS FROM PLACE OF BUSINESS SITUATED AT 38 3RD AVENUE, RONDEBOSCH EAST TO POINTS WITHIN THE WESTERN CAPE PROVINCE AND RETURN.

OP.8246736. (2) LIMOUSINE SERVICES OF DISTINCTION ID NO 200400661323. (3) DISTRICT: CAPE TOWN. POSTAL ADDRESS: P.O. BOX 166, GREEN POINT, 8051. (4)

NEW APPLICATION. (5) 1 X 26 PASSENGERS. (6) THE CONVEYANCE OF TAXI PASSENGERS. (7) AUTHORITY: TOURIST SERVICE _____ FROM PICK UP WITHIN A RADIUS OF 100KM FROM PLACE OF BUSINESS SITUATED AT 261 VICTORIA ROAD, SALT RIVER WITHIN THE RSA AND RETURN ALONG THE SAME ROUTE. OP.8246739. (2) NONTSIKELELO GOLOZA N ID NO 7608300550087. (3) DISTRICT: WYNBERG. POSTAL ADDRESS: 5190 SIVE STREET, OLD CROSS ROAD, NYANGA, 7750. (4) NEW APPLICATION. (5) 1 X 16 PASSENGERS. (6) THE CONVEYANCE OF OTHER. (7) AUTHORITY: CHARTER SERVICE _____ FROM PICK UP POINTS SITUATED WITHIN A RADIUS OF 35KM FROM PLACE OF BUSINESS SITUATED AT NO 5190 SIVE STREET OLD CROSS ROADS NYANGA 7750 TO POINTS WITHIN THE RSA AND RETURN. OP.8246740. (2) HYLTON ROSS TOURS PTY LTD ID NO 200000768607. (3) DISTRICT: CAPE TOWN. POSTAL ADDRESS: P.O. BOX 287, PAARDEN EILAND, 7420. (4) NEW APPLICATION. (5) 1 X 49 PASSENGERS. (6) THE CONVEYANCE OF OTHER. (7) AUTHORITY: CHARTER SERVICE _____ PICK UP AND DROP OFF AT POINTS WITHIN THE REPUBLIC OF SOUTH AFRICA. OP.8246742. (2) HYLTON ROSS TOURS PTY LTD ID NO 200000768607. (3) DISTRICT: CAPE TOWN. POSTAL ADDRESS: P.O. BOX 287, PAARDEN EILAND, 7420. (4) NEW APPLICATION. (5) 1 X 53 PASSENGERS. (6) THE CONVEYANCE OF OTHER. (7) AUTHORITY: CHARTER SERVICE PICK UP AND DROP OFF AT POINS WITHIN THE REPUBLIC OF SOUTH AFRICA. OP.8246743. (2) HYLTON ROSS TOURS PTY LTD ID NO 200000768607. (3) DISTRICT: CAPE TOWN. POSTAL ADDRESS: P.O. BOX 287, PAARDEN EILAND, 7420. (4) NEW APPLICATION. (5) 1 X 53 PASSENGERS. (6) THE CONVEYANCE OF OTHER. (7) AUTHORITY: CHARTER SERVICE _____ PICK UP AND DROP OFF AT POINTS WITHIN THE REPUBLIC OF SOUTH AFRICA. OP.8246745. (2) TJ DEVERSON TJ ID NO 7808305246083. (3) DISTRICT: HERMANUS. POSTAL ADDRESS: 4 MOUNTAIN DRIVE, HERMANUS, HERMANUS, 7200. (4) NEW APPLICATION. (5) 1 X 3 PASSENGERS. (6) THE CONVEYANCE OF OTHER. (7) AUTHORITY: TOURIST _____ FROM PLACE OF BUSINESS, 4 MOUNTAIN DRIVE HERMANUS CENTRAL, WITHIN A PICK UP RADIUS OF 15KM TO POINTS WITHIN HERMANUS AND RETURN. OP.8246755. (2) MOLELEKI E E ID NO 5801017956083. (3) DISTRICT: MALMESBURY. POSTAL ADDRESS: 9849 POLAR PARK, MASIPHUMELELE STREET, MALMESBURY, 7500. (4) NEW APPLICATION. (5) 1 X 14 PASSENGERS. (6) THE CONVEYANCE OF TAXI PASSENGERS. (7) AUTHORITY:

CHARTER SERVICES

FROM PICK UP POINTS WITHIN A RADIUS OF 25KM FROM PLACE OF BUSINESS SITUATED AT 9849 MASIPHUMELELE STREET, POLAR PARK, MALMESBURY WITHIN THE RSA AND RETURN ALONG THE SAME ROUTE. OP.8246757. (2) BUYISWA GXOWA B ID NO 7402160747086. (3) DISTRICT: KUILSRIVIER. POSTAL ADDRESS: 21941 ANELE STREET, BARDALE, MFULENI, 7100. (4) NEW APPLICATION. (5) 1 X 15 PASSENGERS. (6) THE CONVEYANCE OF OTHER. (7) AUTHORITY: CHARTER SERVICE _____ FROM THE PICK UP POINT WITHIN THE RADIUS OF 50KM FROM PLACE OF BUSINESS WHICH IS SITUATED AT NO 21941 ANELE STREET BARDALE MFULENI TO POINTS WITHIN THE REPUBLIC OF SOUTH AFRICA AND RETURN. OP.8246765. (2) VYFER ODENE O ID NO 6812215206089. (3) DISTRICT: BELLVILLE. POSTAL ADDRESS: 4 ASPELING CRESCENT, HIGHBURY PARK, KUILSRIVER, 7580. (4) NEW APPLICATION. (5) 1 X 4 PASSENGERS. (6) THE CONVEYANCE OF TAXI PASSENGERS. (7) AUTHORITY: 122 BELLVILLE - TYGERBERG HOSPITAL _____ FROM TAXI RANK IN SUID STREET BELLVILLE, RIGHT INTO DURBAN ROAD, LEFT AJ WEST STREET, LEFT INTO MARK STREET, LEFT LANDDROS STREET, RIGHT INTO TTENTE MEYER AVE / MIKE PIENAAR BLOUEVARD, LEFT INTO TYGERBERG HOSPITAL AND RETURN ALONG THE SAME ROUTE. 123 BELLVILLE - KARL BREMER HOSPITAL -----FROM TAXI RANK AT SUID STREET BELLVILLE, RIGHT INTO DURBAN ROAD, LEFT TNTO AJ WEST STREET, LEFT INTO MARK STREET, RIGHT INTO LANDDROS STREET, LEFT INTO VOORTREKKER ROAD, RIGHT INTO MIKE PIENAAR BOULEVARD TO KARL BREMER HOSPITAL AND RETURN ALONG THE SAME ROUTE. OP.8246768. (2) QUENTIN HUGO BALIE QH ID NO 8011055104086. (3) DISTRICT: STELLENBOSCH. POSTAL ADDRESS: 4 MADELIEFIE STREET, TENNANTVILLE, STELLENBOSGCG, 7606. (4) NEW APPLICATION. (5) 1 X 10 PASSENGERS. (6) THE CONVEYANCE OF OTHER. (7) AUTHORITY: SCHOLAR TRANSPORT _____ FROM PLACE OF BUSINESS AT 4 MADELIEFIE STREET IN TENNANTVILLE, COLLECT CHILDREN AT THEIR RESPECTIVE HOMES IN CLOETESVILLE DROP THEM AT 1 DR MALAN STREET LA COLLINE AT AKKERDOPPIES KLEUTERSKOOL AND IN IDASVALLEY AT HOERSKOOL LUCKHOFF AND RETURN. TIMETABLE _____ MORNING 06:45-08:00 AFTERNOON 14:00-17:00 OP.8246779. (2) MATIWANE L ID NO 6609235753086. (3) DISTRICT: WYNBERG. POSTAL ADDRESS: NO 3 MSOBOMVU, GUGULETHU, GUGULETHU, 7750. (4) NEW APPLICATION. (5) 1 X 15 PASSENGERS. (6) THE CONVEYANCE OF OTHER. (7) AUTHORITY: CHARTER SERVICE

FROM THE PICK UP POINT WITH THE RADIUS OF 50KM FROM THE PLACE OF BUSINESS WHICH IS SITUATED AT NO.3 MSOBOMVU GUGULETU 7750 TO PLACES WITHIN THE REPUBLIC OF SOUTH AFRICA AND RETURN.

OP.8246784. (2) ZWAKALA ZWELIDUMILE Z ID NO 6106045876082. (3) DISTRICT: KUILSRIVIER. POSTAL ADDRESS: 55182 KUYASA, KHAYELITSHA, KHAYELITSHA, 7784. (4) NEW APPLICATION. (5) 1 X 13 PASSENGERS. (6) THE CONVEYANCE OF TAXI PASSENGERS. (7) AUTHORITY:

L68-SUBURBAN BLISS - ATHLONE

FROM TAXI RANK SITUATED AT SUBURBAN BLISS, LEFT INTO SYMPHONY ROAD, RIGHT INTO HINDLE ROAD, RIGHT ONTO R300, RIGHT ONTO N2 ALONG N2, LEFT INTO BORCHARDS QUARRY ROAD, RIGHT INTO NY108, INTO KLIPFONTEIN ROAD, LEFT INTO OLD KLIPFONTEIN ROAD TO INTERCHANGE ALONG THE RAILWAY STATION ATHLONE AND

RETURN ALONG THE ROUTE SUBJECT TO THE CONDITION THAT NO PASSENGERS ARE LOADED IN DELFT & MAIN ROAD AFTER THE VEHICLE LEAVES SUBURBAN BLISS RANK. L69-SUBURBAN BLISS - MOWBRAY

FROM TAXI RANK SITUATED AT SUBURBAN BLISS, LEFT INTO SYMPHONY ROAD, RIGHT INTO HINDLE ROAD, RIGHT ONTO R300, RIGHT ONTO N2, ALONG N2, LEFT INTO BORCHARDS QUARRY ROAD, RIGHT INTO NY108, INTO KLIPFONTEIN ROAD ALONG KLIPFONTEIN ROAD WHICH BECOMES DURBAN ROAD, INTO PETERS ROAD, MOWBRAY AND RETURN ALONG THE SAME ROUTE SUBJECT TO THE CONDITION THAT NO PASSENGERS ARE

LOADED IN DELFT & MAIN ROAD AFTER THE VEHICLE LEAVES SUBURBAN BLISS RANK. L71-SUBURBAN BLISS - CAPE TOWN

FROM TAXI RANK SITUATED AT SUBURBAN BLISS, LEFT INTO SYMPHONY ROAD, RIGHT INTO HINDLE ROAD, RIGHT INTO R300, RIGHT ONTO N2 WHICH BECOMES SETTLERS WAY, EASTERN BOULEVARD, LEFT INTO OSWALD PIROW ROAD, RIGHT ONTO THE CAPE TOWN STATION DECK AND RETURN ALONG THE SAME ROUTE SUBJECT TO THE CONDITION

THAT NO PASSENGERS ARE LOADED IN DELFT AND MAIN ROAD AFTER THE VECHICLE LEAVES SURBURBAN BLISS RANK.

K76-SUBURBAN BLISS - KILLARNEY

FROM TAXI RANK AT SUBURBAN BLISS, LEFT INTO SYMPHONY ROAD, RIGHT INTO HINDLE ROAD, RIGHT INTO R300, RIGHT INTO N2, RIGHT INTO VANGUARD DRIVE, LEFT AT OFF RAMP INTO BOSMANSDAM ROAD, PROCEED ALONG BOSMANSDAM ROAD, RIGHT

INTO MARINE TO BLUE PETER HOTEL, BLAAUWBERG, PROCEED ALONG MARINE DRIVE TO

MELKBOSSTRAND, PROCEED OVER THE R27, WEST COAST ROAD TO N7, RIGHT INTO N7 TO POTSDAM ROAD TO TAXI RANK AT KILLARNEY AND RETURN ALONG THE SAME ROUTE.

L70 - SUBURBAN BLISS TO CAPE TOWN

FROM TAXI RANK SITUATED AT SUBURBAN BLISS, LEFT INTO SYMPHONY ROAD, RIGHT INTO HINDLE ROAD, RIGHT ONTO R300, RIGHT ONTO N2 ALONG N2, LEFT INTO BORCHARDS QUARRY ROAD, RIGHT INTO NY108, INTO KLIPFONTEIN ROAD ALONG KLIPFONTEIN ROAD WHICH BECOMES VICTORIA ROAD, ALONG VICTORIA ROAD WHICH BECOMES SIR LOWRY ROAD, RIGHT INTO OSWALD PIROW ROAD, LEFT INTO THE CAPE TOWN STATION DECK DROP OFF AND RETURN ALONG THE SAME ROUTE SUBJECT TO THE CONDITION THAT NO PASSENGERS ARE LOADED IN DELFT & MAIN ROAD AFTER THE VEHICLE LEAVES SURBURBAN BLISS RANK. OP.8246788. (2) ABRAHAMS EDEROOS E ID NO 4302215008083. (3) DISTRICT: CAPE TOWN. POSTAL ADDRESS: 10 FERNDALE RD, MAITLAND, 7405. (4) NEW APPLICATION. (5) 1 X 15 PASSENGERS. (6) THE CONVEYANCE OF TAXI PASSENGERS. (7) AUTHORITY: L23 CAPE TOWN STATION DECK - MELKBOSSTRAND _____ FROM CAPE TOWN STATION TOP DECK LEFT INTO OSWALD PIROW AT ROBOTS TURN RIGHT INTO N1, LEFT INTO KOEBERG ROAD ALONG KOEBERG ROAD TOWARDS KILLARNEY, LEFT INTO BLAAUBERG ROAD, ALONG BLAAUBERG ROAD UNTIL OTTO DU PLESSIS TURN-OFF, RIGHT INTO OTTO DU PLESSIS ROAD, ALONG OTTO DU PLESSIS DRIIVE, CONTINUE ALONG OTTO DU PLESSIS DRIVE TOWARD MELKBOSSTRAND, ONTO M14, CONTINUE OVER WEST COAST ROAD, INTO M18, RIGHT INTO POTSDAM ROAD TO KILLARNEY INTERCHANGE, INTO KOEBERG ROAD, LEFT INTO MONTAGUE DRIVE, ALONG MONTAGUE DRIVE INTO SUMMER GREENS MAIN ROAD, TO THE STATION AND RETURN INTO BOSMANSDAM ROAD, LEFT INTO KOEBERG ROAD, RIGHT INTO SECTION ROAD, LEFT TNTO PAARDEN EILAND ROAD TO PAARDEN EILAND AND RETURN INTO SECTION ROAD, RIGHT INTO KOEBERG ROAD, RIGHT INTO VOORTREKKER ROAD, ALONG VOORTREKKER ROAD, INTO ALBERT STREET, LEFT INTO RUSSEL STREET, RIGHT INTO SIR LOWRY ROAD, RIGHT INTO OSWALD PIROW ROAD, LEFT INTO TOP DECK CAPE RAILWAY STATION. L24 CAPE TOWN STATION DECK - SANDRIFT - MONTAGUE GARDENS _____ FROM TOP DECK INTERCHANGE LEFT INTO OSWALD PIROW ROAD, AT LAST ROBOT TURN RIGHT INTO THE N1 FREEWAY, CONTINUE TILL BROOKLY TURN-OFF, TURN RIGHT INTO SECTION STREET AND THEN LEFT INTO KOEBERG ROAD, RIGHT INTO BOSMANDAM ROAD. RIGHT INTO SUMMER GREENS MAIN ROAD TOWARDS CENTURY CITY AND RETURN ALONG MAIN ROAD, INTO RAILWAY ROAD MONTAGUE GARDENS, LEFT INTO LINK ROAD, LEFT INTO MONTAGUE DRIVE, RIGHT INTO MARCONI ROAD, LEFT INTO MONTAGUE DRIVE, RIGHT INTO KOEBERG ROAD, ALONG KOEBERG ROAD, INTO POTSDAM ROAD THROUGH KILLARNEY GARDENS, DU NOON, LEFT INTO N7, ALONG N7 PAST FRANKDALE AND MORNIGSTAR, RETURN AS FOLLOWS: LEFT INTO M19, ALONG M19 LEFT INTO WEST COAST ROAD, RIGHT INTO SANDOWN ROAD, TURN BACK INTO WEST COAST ROAD, RIGHT INTO OTTO DU PLESSIS DRIVE, LEFT INTO ZASTRON ROAD RIGHT INTO ASCOT ROAD, INTO ARY ROAD, RIGHT KOEBERG ROAD, RIGHT INTO VOORTREKKER ROAD, CONTINUE INTO ALBERT ROAD LEFT INTO RUSSUELL STREET, RIGHT INTO SIR LOWRY ROAD, RIGHT INTO OSWALD PIROW LEFT ONTO TOP DECK CAPE TOWN STATION. L25 CAPE TOWN STATION DECK - SANDRIFT - MONTAGUE GARDENS _____ DEPART CAPE TOWN STATION TOP DECK TURN LEFT INTO OSWALD PIROW ROAD, PROCEED TILL THE LAST SET OF ROBOTS THEN TURN RIGHT TO PROCEED ALONG THE N1 UNTIL THE KOEBERG ROAD TURN OFF AT BROOKLYN, PROCEED ALONG KOEBERG ROAD, TURN RIGHT INTO BOSMANSDAM ROAD VIA SANDRIFT, LEFT INTO MONTAGUE DRIVE MONTAGUE GARDENS AND RETURN AS FOLLOWS: LEFT INTO FREEDOM ROAD OR RACE COURSE ROAD. LEFT INTO KOEBERG ROAD VIA CAMBRIDGE TAXI RANK, PROCEED ALONG KOEBERG ROAD TO CAPE TOWN AND TURN LEFT ONTO N1 AND PROCEED UNTIL OSWALD PIROW ROAD TURN-OFF AND TURN ONTO THE TOP DECK CAPE TOWN STATION. L26 CAPE TOWN STATION - MILNERTON ------FROM TOP DECK TAXI RANK LEFT INTO OSWALD PIROW, AT ROBOT TURN RIGHT INTO

THE N1 CONTINUE ALONG THE N1 UNTIL EXIT R27 ONTO MARINE DRIVE CONTINUE

THROUGH PAARDEN EILAND TURN RIGHT INTO SECTION STREET THEN LEFT INTO KOEBERG ROAD AND PROCEED ALONG AS FOLLOWS: TURN LEFT INTO ZASTRON ROADLEFT INTO ASCOT ROAD, LEFT INTO LOXTON ROAD, RIGHT INTO KOEBERG ROAD VIA CAMBRIDGE TAXI RANK, PROCEED ALONG KOEBERG ROAD UNTIL VOORTREKKER ROAD MAITLAND TURN RIGHT INTO VOORTREKKER ROAD INTO ALBERT ROAD INTO RUSSELL STREET, RIGHT INTO SIR LOWRY ROAD RIGHT INTO OSWALD PIROW ROAD, LEFT INTO TOP DECK CAPE TOWN STATION TAXI INTERCHANGE. L27 CAPE TOWN - TABLE VIEW ------FROM CAPE TOWN STATION TOP DECK, LEFT AT OSWALD PIROW DRIVE INTO DOCK ROAD TO PAARDEN EILAND THEN INTO MARINE DRIVE RIGHT INTO BOUNDARY ROAD, LEFT INTO KOEBERG ROAD, LEFT INTO BLAAUBERG ROAD TO PARKLANDS ESTATE, SUNNYDALE, TABLE VIEW LEFT OTTO DU PLESSIS DRIVE INTO MARINE DRIVE TO CAPE TOWN STATION TOP DECK. L28 CAPE TOWN - KOEBERG POWER STATION _____ FROM CAPE TOWN STATION DECK, LEFT INTO OSWALD PIROW DRIVE, INTO DOCK ROAD AND OVER MARINE DRIVE, THROUGH PAARDEN EILAND RIGHT AT SECTION STREET, LEFT INTO KOEBERG ROAD, RIGHT AT BLAAUWBERG ROAD INTO TABLE VIEW BAYSIDE, CONTINUE TO OTTO DU PLESSIS DRIVE TO KOEBERG POWER STATION AND RETURN AS FOLLOWS ONTO WEST COAST ROAD, LEFT INTO BLAAUWBERG ROAD, RIGHT KOEBERG ROAD, LEFT CORONATION ROAD, ROYAL OR VOORTREKKER ROAD, RIGHT STATION ROAD, VIA MAITLAND STATION THEN ONTO VOORTREKKER ROAD TOWARDS SALTRIVER ROAD TRAFFIC CIRCLE INTO ALBERT ROAD, LEFT INTO RUSSEL STREET, RIGHT INTO SIR LOWRY ROAD, RIGHT OSWALD PIROW DRIVE, LEFT INTO THE CAPE TOWN STATION DECK AND RETURN. M13 CAPE TOWN - SUMMER GREENS _____ FROM CAPE TOWN STATION TOP DECK, TURN LEFT INTO OSWALD PIROW STREET, AT OFF-RAMP TO N1 TURN RIGHT AND PROCEED ALONG THE N1 TILL THE EXIT 10 FOR THE N7 CONTINUE ALONG N7 AND TURN LEFT INTO BOSMANSDAMRAOD AND LEFT INTO SUMMER GREENS DRIVE TERMINATE JOURNEY AT THE TAXI DROP OFF POINT AT 7-ELEVEN. RETURN TO CAPE TOWN AS FOLLOWS: PROCESS ALONG SUMMER GREENS DRIVE TURN RIGHT INTO MONTAGUE DRIVE LEFT INTO FREEDOM WAY LEFT INTO KOEBERG ROAD, LEFT INTO VOORTREKKER ROAD RIGHT INTO STATION ROAD DROP OFF PASSENGERS AT MAITLAND STATION AND RETURN TO VOORTREKKER ROAD INTO ALBERT ROAD, LEFT INTO RUSSEL STREET, RIGHT INTO OSWALD PIROW STREET TURN LEFT ONTO TOP DECK TAXI INTERCHANGE CAPE TOWN STATION. M12 CAPE TOWN - PHOENIX, JOE SLOVO, SUMMER GREENS, CENTURY CITY SHUTTLE STOP _____ DEPART CAPE TOWN STATION TOP DECK, LEFT INTO OSWALD PIROW RIGHT ONTO THE N1, LEFT ONTO MARINE DRIVE AT EXIT R27 CONTINUE ALONG MARINE DRIVE THROUGH PAARDEN EILAND INTO OTTO DU PLESSIS DRIVE THEN TURN RIGHT INTO BORDER ROAD WHICH BECOMES ZASTRON STREET OR TURN RIGHT INTO LOXTON ROAD, LEFT INTO ASCOT ROAD INTO BORDER ROAD INTO ZASTRON STREET, THEN LEFT INTO KOEBERG ROAD, THEN RIGHT INTO SCHOOL STREET WHICH BECOMES MILKY WAY, RIGHT INTO

FREEDOM WAY, RIGHT INTO MONTAGUE DRIVE INTO SUMMER GREENS DRIVE DROPPING PASENGERS OFF ALONG THE WAY WITH THE JOURNEY TERMINATING AT 7-ELEVEN TAXI DROP OFF POINT IN SUMMER GREENS. RETURN JOURNEY IS AS FOLLOWS: DEPART SUMMER GREENS INTO MONTAGUE DRIVE INTO FREEDOM WAY, LEFT INTO KOEBERG ROAD TO N1 TURN-OFF TO CAPE TOWN STATION TAXI INTERCHANGE. L29 CAPE TOWN - TABLEVIEW - MELKBOSSTRAND _____ DEPART CAPE TOWN STATION DECK LEFT INTO OSWALD PIROW, RIGHT ONTO THE N1, LEFT INTO SECTION STREET, LEFT INTO KINGS ROAD ALONG KINGS ROAD, RIGHT INTO WEMYSS STREET, LEFT INTO KOEBERG ROAD, LEFT INTO BOUNDARY ROAD OR LOXTON ROAD OR RACE COURSE ROAD, RIGHT INTO OTTO DU PLESSIS ROAD, RIGHT INTO BLAAUWBERG ROAD, INTO SERVICE ROAD INTO MARINE CIRCLE, RIGHT INTO BEACH ROAD, INTO PERLEMOENSTREET, LEFT INTO WAVE STREET, INTO OTTO DU PLESSIS DRIVE, ALONG OTTO DU PLESSIS DRIVE, TO MELKBOSSTRAND AND RETURN AS FOLLOWS: OTTO DU PLESSIS DRIVE, LEFT INTO BLAAUWBERG BOULEVARD, BAYSIDE CENTRE TABLE VIEW PICK-UP POINT LEFT INTO RAATZ DRIVE, INTO JANSENS AVENUE, LEFT INTO BLAAUWBERG ROAD, ALONG BLAAUWBERG ROAD, RIGHT KOEBERG ROAD, LEFT INTO FREEDOM ROAD RETURN INTO KOEBERG ROAD, LEFT INTO TYGERHOF ROAD, RIGHT INTO DANIEL ROAD, INTO CHEPTOWE ROAD, RIGHT INTO GANNET ROAD, LEFT INTO CLUCKMANN ROAD, LEFT INTO NAHUM ROAD, INTO WILLIAM MASON ROAD, LEFT INTO KOEBERG ROAD, ALONG KOEBERG ROAD, LEFT INTO PIET GROBELR ROAD, RIGHT INTO PRINCESS ALICE ROAD, LEFT INTO CLARENDON STREET OR LADY ANNE ROAD, LEFT INTO KOEBERG ROAD, RIGHT INTO CORONATION ROAD OR VOORTREKKER ROAD TO SALT RIVER CIRCLE INTO ALBERT ROAD, LEFT INTO RUSSEL STREET, RIGHT INTO SIR LOWRY ROAD RIGHT INTO OSWALD PIROW, LEFT ONTO TOP DECK TAXI INTERCHANGE. M14 CAPE TOWN - BROOKLYN, RUGBY, CAMBRIDGE _____ DEPART CAPE TOWN STATION DECK, LEFT INTO OSWALD PIROW, RIGHT ONTO N1, LEFT INTO SECTION STREET, LEFT INTO KINGS ROAD, RIGHT INTO VAN RIEBEEECK ROAD, LEFT INTO KOEBERGS ROAD OR CONTINUE ALONG KINGS ROAD, TURN RIGHT INTO JUSTIN STREET, LEFT INTO KOEBERG ROAD, CONTINUE ALONG KOERBERG ROAD TILL CAMBRIDGE CENTRE POINT AND RETURN ALONG KOERBERG ROAD TO MAITLAND STATION, TURN LEFT INTO CORONATION ROAD OR ROYAL ROAD OR VOORTEKKER ROAD, TURN RIGHT INTO STATION ROAD. DROP OFF PASSENGERS AND RETURN EITHER VIA VOORTREKKER ROAD INTO ALBERT ROAD AT SALT RIVER TRAFFIC CIRCLE INTO ALBERT ROAD, LEFT INTO RUSSEL STREET RIGHT INTO OSWALD PIROW STREET, LEFT INTO CAPE TOWN STATION DECK TAXI INTERCHANGE. OP.8246802. (2) MNTONGA MZWAMADODA M ID NO 6305105928086. (3) DISTRICT: WYNBERG. POSTAL ADDRESS: NY120 - NO.8, GUGULETU, 7750 C/O BLOSSOM DYAKOPU 9630 DYAKALASHE STREET, LOWER CROSS ROADS, PHILLIPI, 7785. (4) NEW APPLICATION. (5) 1 X 14 PASSENGERS. (6) THE CONVEYANCE OF TAXI PASSENGERS. (7) AUTHORITY: M74.GUGULETU - MOWBRAY _____ FROM TAXI RANK AT EYONA, RIGHT INTO NY1, LEFT INTO KLIPFONTEIN ROAD, ALONG KLIPFONTEIN ROAD WHICH BECOMES DURBAN ROAD INTO PETERS ROAD AT THE

EASTERN

SIDE OF MOWBRAY AND RETURN. P65.GUGULETU - ATHLONE _____ FROM GUGULETU EYONA TAXI RANK, RIGHT INTO NY1, LEFT INTO NY108, WHICH BECOMES KLIPFONTEIN ROAD, TURN RIGHT INTO DOBSON STREET, INTO ATHLONE AND RETURN THE SAME ROUTE. OP.8246803. (2) BOKILENI FRIDAY F ID NO 4404165141086. (3) DISTRICT: WYNBERG. POSTAL ADDRESS: NY126 ROOM 27, GUGULETU, 7750 C/O BLOSSOM DYAKOPU 9630 DYAKALASHE STREET, LOWER CROSS ROADS, PHILLIPI, 7785. (4) NEW APPLICATION. (5) 1 X 14 PASSENGERS. (6) THE CONVEYANCE OF TAXI PASSENGERS. (7) AUTHORITY: D16.GUGULETU - CAPE TOWN _____ FROM TAXI RANK AT EYONA GUGULETU, RIGHT INTO NY1, LEFT INTO KLIPFONTEIN ROAD, INTO DURBAN ROAD, INTO ST PETERS ROAD, RIGHT INTO MAIN ROAD MOWBRAY, ALONG MAIN ROAD WHICH BECOMES VICTORIA ROAD, WHICH BECOMES SIR LOWRY ROAD, RIGHT INTO OSWALD PIROW STREET, LEFT INTO TOP DECK CAPE TOWN RAILWAY STATION CAPE TOWN AND RETURN ALONG THE SAME ROUTE. K36.GUGULETU - KILLARNEY _____ FROM EYONA TAXI RANK, RIGHT INTO NY1, LEFT INTO KLIPFONTEIN ROAD, RIGHT INTO DUINEFONTEIN ROAD, LEFT INTO N2, RIGHT INTO VANGUARD DRIVE, RIGHT INTO VIKING WAY, LEFT INTO SHOWGROUND AVENUE AND DROP-OFF, BACK TO SHOWGROUND AVENUE, RIGHT INTO VIKING WAY, RIGHT INTO VANGUARD DRIVE, JOIN AND CONTINUE WITH N7, LEFT BOSMANSDAMWEG, LEFT INTO CENTURY AVENUE AND DROP-OFF AT RATANGA JUNCTION, RETURN BACK TO CENTURY AVENUE JOIN AND PROCEED WITH MONTAGUE DRIVE, RIGHT AT KOEBERG ROAD, LEFT INTO BLAAUWBERG, PROCEED ALONG MARINE DRIVE TO MELKBOSSTRAND, PROCEED OVER THE R27, WEST COAST ROAD TO Ν7, RIGHT INTO N7, ALONG N7 TO POTSDAM ROAD, RIGHT INTO POTSDAM ROAD, ALONG POTSDAM ROAD TO TAXI RANK AT KILLARNEY AND RETURN FROM KILLARNEY RIGHT KOEBERG ROAD, LEFT PLATTEKLOOF ROAD, RIGHT N7 CONTINUE AND JOIN VANGUARD DRIVE, LEFT N2, LEFT DUINEFONTEIN, RIGHT NY1, LEFT NY108, RIGHT NY6, LEFT NY5, RIGHT NY78, RIGHT INTO NY3A, RIGHT INTO NY1, RIGHT INTO EYONA RANK. J80.GUGULETU - KILLARNEY VIA MELKBOSSTRAND ------FROM EYONA RANK GUGULETU, RIGHT INTO NY1, LEFT INTO NY108, RIGHT INTO DUINEFONTEIN, LEFT INTO N2, RIGHT INTO VANGUARD DRIVE, LEFT INTO BOSMANSDAM ROAD, RIGHT INTO MONTAGUE DRIVE, RIGHT INTO KOEBERG ROAD, LEFT INTO BLAAUWBERG ROAD, RIGHT INTO MARINE DRIVE TO BLUE PETER HOTEL, BLAAUWBERG PROCEED ALONG MARINE DRIVE WHICH BECOMES OTTO DU PLESSIS DRIVE TO MELKBOSSTRAND, PROCEED OVER THE R27 WEST COAST ROAD TO N7, TURN RIGHT AT Ν7 ALONG N7 TO POTSDAM ROAD, RIGHT INTO POTSDAM ROAD TO TAXI RANK AT KILLARNEY AND RETURN ALONG THE SAME ROUTE. C16.GUGULETU - CAPE TOWN

FROM EYONA TAXI RANK AT GUGULETU, RIGHT INTO NY 1, LEFT INTO KLIPFONTEIN ROAD, RIGHT INTO DUINEFONTEIN ROAD, LEFT INTO N2 WHICH BECOMES SETTLERS WAY, ALONG EASTERN BOULEVARD, LEFT INTO OSWALD PIROW ROAD, RIGHT TO TOP

DECK CAPE TOWN RAILWAY STATION AND RETURN ALONG THE SAME ROUTE. M74.GUGULETU - MOWBRAY _____ FROM TAXI RANK AT EYONA, RIGHT INTO NY1, LEFT INTO KLIPFONTEIN ROAD, ALONG KLIPFONTEIN ROAD WHICH BECOMES DURBAN ROAD INTO PETERS ROAD AT THE EASTERN SIDE OF MOWBRAY AND RETURN. P65.GUGULETU - ATHLONE _____ FROM GUGULETU EYONA TAXI RANK, RIGHT INTO NY1, LEFT INTO NY108, WHICH BECOMES KLIPFONTEIN ROAD, TURN RIGHT INTO DOBSON STREET, INTO ATHLONE AND RETURN THE SAME ROUTE. OP.8246804. (2) NYATHELA MLAMLI M ID NO 7112305374080. (3) DISTRICT: WYNBERG. POSTAL ADDRESS: 26 SETH ROAD, HAZELDENE, PHILLIPI, 7750 C/O BLOSSOM DYAKOPU 9630 DYAKALASHE STREET, LOWER CROSS ROADS, PHILLIPI, 7785. (4) NEW APPLICATION. (5) 1 X 14 PASSENGERS. (6) THE CONVEYANCE OF TAXI PASSENGERS. (7) AUTHORITY: M74.GUGULETU - MOWBRAY _____ FROM TAXI RANK AT EYONA, RIGHT INTO NY1, LEFT INTO KLIPFONTEIN ROAD, ALONG KLIPFONTEIN ROAD WHICH BECOMES DURBAN ROAD INTO PETERS ROAD AT THE EASTERN SIDE OF MOWBRAY AND RETURN. P65.GUGULETU - ATHLONE _____ FROM GUGULETU EYONA TAXI RANK, RIGHT INTO NY1, LEFT INTO NY108, WHICH BECOMES KLIPFONTEIN ROAD, TURN RIGHT INTO DOBSON STREET, INTO ATHLONE AND RETURN THE SAME ROUTE. J80.GUGULETU - KILLARNEY VIA MELKBOSSTRAND _____ FROM EYONA RANK GUGULETU, RIGHT INTO NY1, LEFT INTO NY108, RIGHT INTO DUINEFONTEIN, LEFT INTO N2, RIGHT INTO VANGUARD DRIVE, LEFT INTO BOSMANSDAM ROAD, RIGHT INTO MONTAGUE DRIVE, RIGHT INTO KOEBERG ROAD, LEFT INTO BLAAUWBERG ROAD, RIGHT INTO MARINE DRIVE TO BLUE PETER HOTEL, BLAAUWBERG PROCEED ALONG MARINE DRIVE WHICH BECOMES OTTO DU PLESSIS DRIVE TO MELKBOSSTRAND, PROCEED OVER THE R27 WEST COAST ROAD TO N7, TURN RIGHT AT Ν7 ALONG N7 TO POTSDAM ROAD, RIGHT INTO POTSDAM ROAD TO TAXI RANK AT KILLARNEY AND RETURN ALONG THE SAME ROUTE. K36.GUGULETU - KILLARNEY _____ FROM EYONA TAXI RANK, RIGHT INTO NY1, LEFT INTO KLIPFONTEIN ROAD, RIGHT INTO DUINEFONTEIN ROAD, LEFT INTO N2, RIGHT INTO VANGUARD DRIVE, RIGHT TNTO VIKING WAY, LEFT INTO SHOWGROUND AVENUE AND DROP-OFF, BACK TO SHOWGROUND AVENUE, RIGHT INTO VIKING WAY, RIGHT INTO VANGUARD DRIVE, JOIN AND CONTINUE WITH N7, LEFT BOSMANSDAMWEG, LEFT INTO CENTURY AVENUE AND DROP-OFF AT RATANGA JUNCTION, RETURN BACK TO CENTURY AVENUE JOIN AND PROCEED WITH MONTAGUE DRIVE, RIGHT AT KOEBERG ROAD, LEFT INTO BLAAUWBERG, PROCEED ALONG MARINE DRIVE TO MELKBOSSTRAND, PROCEED OVER THE R27, WEST COAST ROAD TO Ν7,

RIGHT INTO N7, ALONG N7 TO POTSDAM ROAD, RIGHT INTO POTSDAM ROAD, ALONG POTSDAM ROAD TO TAXI RANK AT KILLARNEY AND RETURN FROM KILLARNEY RIGHT KOEBERG ROAD, LEFT PLATTEKLOOF ROAD, RIGHT N7 CONTINUE AND JOIN VANGUARD DRIVE, LEFT N2, LEFT DUINEFONTEIN, RIGHT NY1, LEFT NY108, RIGHT NY6, LEFT NY5, RIGHT NY78, RIGHT INTO NY3A, RIGHT INTO NY1, RIGHT INTO EYONA RANK. D16.GUGULETU - CAPE TOWN _____ FROM TAXI RANK AT EYONA GUGULETU, RIGHT INTO NY1, LEFT INTO KLIPFONTEIN ROAD, INTO DURBAN ROAD, INTO ST PETERS ROAD, RIGHT INTO MAIN ROAD MOWBRAY, ALONG MAIN ROAD WHICH BECOMES VICTORIA ROAD, WHICH BECOMES SIR LOWRY ROAD, RIGHT INTO OSWALD PIROW STREET, LEFT INTO TOP DECK CAPE TOWN RAILWAY STATION CAPE TOWN AND RETURN ALONG THE SAME ROUTE. C16.GUGULETU - CAPE TOWN _____ FROM EYONA TAXI RANK AT GUGULETU, RIGHT INTO NY 1, LEFT INTO KLIPFONTEIN ROAD, RIGHT INTO DUINEFONTEIN ROAD, LEFT INTO N2 WHICH BECOMES SETTLERS WAY, ALONG EASTERN BOULEVARD, LEFT INTO OSWALD PIROW ROAD, RIGHT TO TOP DECK CAPE TOWN RAILWAY STATION AND RETURN ALONG THE SAME ROUTE. 6.GUGULETU - SEA POINT _____ FROM EYONA TAXI RANK AT GUGULETU, RIGHT INTO NY 1, LEFT INTO NY 3, LEFT INTO NY 78, BACK INTO NY 3, LEFT INTO NY 1, LEFT INTO NY 75, RIGHT INTO NΥ 72, RIGHT INTO LANSDOWNE ROAD, RIGHT INTO DUINEFONTEIN ROAD, LEFT INTO SETTLERS WAY, ALONG EASTERN BOULEVARD, LEFT INTO OSWALD PIROW ROAD, RIGHT TO DROP -OFF AT TOP DECK CAPE TOWN RAILWAY STATION, LEFT INTO OSWALD PIROW ROAD, LEFT INTO HERTZOG BOULEVARD, LEFT INTO HEERENGRACHT, RIGHT INTO STRAND STREET, RIGHT INTO CHIAPPINI STREET, LEFT INTO SOMERSET ROAD, ALONG SOMERSET ROAD WHICH BECOMES MAIN ROAD TO REGENT STREET SEA POINT (DROP-OFF ONLY) AND RETURN ALONG THE SAME ROUTE SUBJECT TO THE CONDITION THAT PASSENGERS MAY ONLY BE PICKED UP ON THE RETURN JOURNEY AT TOP DECK CAPE TOWN RAILWAY STATION. OP.8246805. (2) ZENZE XOLISA X ID NO 7809075574084. (3) DISTRICT: KUILSRIVIER. POSTAL ADDRESS: DELFT, 7100. (4) NEW APPLICATION. (5) 1 X 15 PASSENGERS. (6) THE CONVEYANCE OF TAXI PASSENGERS. (7) AUTHORITY: OP.8246806. (2) MBEKENI ZAMIKHAYA NICOLAS ZN ID NO 6804066404087. (3) DISTRICT: WYNBERG. POSTAL ADDRESS: NY 95 NO 47, GUGULETU, GUGULETU, 7750 C/O BLOSSOM DYAKOPU 9630 DYAKALASHE STREET, LOWER CROSS ROADS, PHILLIPI, 7785. (4) NEW APPLICATION. (5) 1 X 14 PASSENGERS. (6) THE CONVEYANCE OF TAXI PASSENGERS. (7) AUTHORITY: C16.GUGULETU - CAPE TOWN _____ FROM EYONA TAXI RANK AT GUGULETU, RIGHT INTO NY 1, LEFT INTO KLIPFONTEIN ROAD, RIGHT INTO DUINEFONTEIN ROAD, LEFT INTO N2 WHICH BECOMES SETTLERS WAY, ALONG EASTERN BOULEVARD, LEFT INTO OSWALD PIROW ROAD, RIGHT TO TOP DECK CAPE TOWN RAILWAY STATION AND RETURN ALONG THE SAME ROUTE. D16.GUGULETU - CAPE TOWN FROM TAXI RANK AT EYONA GUGULETU, RIGHT INTO NY1, LEFT INTO KLIPFONTEIN ROAD, INTO DURBAN ROAD, INTO ST PETERS ROAD, RIGHT INTO MAIN ROAD MOWBRAY,

ALONG MAIN ROAD WHICH BECOMES VICTORIA ROAD, WHICH BECOMES SIR LOWRY ROAD. RIGHT INTO OSWALD PIROW STREET, LEFT INTO TOP DECK CAPE TOWN RAILWAY STATION CAPE TOWN AND RETURN ALONG THE SAME ROUTE. K36.GUGULETU - KILLARNEY _____ FROM EYONA TAXI RANK, RIGHT INTO NY1, LEFT INTO KLIPFONTEIN ROAD, RIGHT INTO DUINEFONTEIN ROAD, LEFT INTO N2, RIGHT INTO VANGUARD DRIVE, RIGHT INTO VIKING WAY, LEFT INTO SHOWGROUND AVENUE AND DROP-OFF, BACK TO SHOWGROUND AVENUE, RIGHT INTO VIKING WAY, RIGHT INTO VANGUARD DRIVE, JOIN AND CONTINUE WITH N7, LEFT BOSMANSDAMWEG, LEFT INTO CENTURY AVENUE AND DROP-OFF AT RATANGA JUNCTION, RETURN BACK TO CENTURY AVENUE JOIN AND PROCEED WITH MONTAGUE DRIVE, RIGHT AT KOEBERG ROAD, LEFT INTO BLAAUWBERG, PROCEED ALONG MARINE DRIVE TO MELKBOSSTRAND, PROCEED OVER THE R27, WEST COAST ROAD TO Ν7. RIGHT INTO N7, ALONG N7 TO POTSDAM ROAD, RIGHT INTO POTSDAM ROAD, ALONG POTSDAM ROAD TO TAXI RANK AT KILLARNEY AND RETURN FROM KILLARNEY RIGHT KOEBERG ROAD, LEFT PLATTEKLOOF ROAD, RIGHT N7 CONTINUE AND JOIN VANGUARD DRIVE, LEFT N2, LEFT DUINEFONTEIN, RIGHT NY1, LEFT NY108, RIGHT NY6, LEFT NY5, RIGHT NY78, RIGHT INTO NY3A, RIGHT INTO NY1, RIGHT INTO EYONA RANK. J80.GUGULETU - KILLARNEY VIA MELKBOSSTRAND _____ FROM EYONA RANK GUGULETU, RIGHT INTO NY1, LEFT INTO NY108, RIGHT INTO DUINEFONTEIN, LEFT INTO N2, RIGHT INTO VANGUARD DRIVE, LEFT INTO BOSMANSDAM ROAD, RIGHT INTO MONTAGUE DRIVE, RIGHT INTO KOEBERG ROAD, LEFT INTO BLAAUWBERG ROAD, RIGHT INTO MARINE DRIVE TO BLUE PETER HOTEL, BLAAUWBERG PROCEED ALONG MARINE DRIVE WHICH BECOMES OTTO DU PLESSIS DRIVE TO MELKBOSSTRAND, PROCEED OVER THE R27 WEST COAST ROAD TO N7, TURN RIGHT AT Ν7 ALONG N7 TO POTSDAM ROAD, RIGHT INTO POTSDAM ROAD TO TAXI RANK AT KILLARNEY AND RETURN ALONG THE SAME ROUTE. M74.GUGULETU - MOWBRAY _____ FROM TAXI RANK AT EYONA, RIGHT INTO NY1, LEFT INTO KLIPFONTEIN ROAD, ALONG KLIPFONTEIN ROAD WHICH BECOMES DURBAN ROAD INTO PETERS ROAD AT THE EASTERN SIDE OF MOWBRAY AND RETURN. P65.GUGULETU - ATHLONE _____ FROM GUGULETU EYONA TAXI RANK, RIGHT INTO NY1, LEFT INTO NY108, WHICH BECOMES KLIPFONTEIN ROAD, TURN RIGHT INTO DOBSON STREET, INTO ATHLONE AND RETURN THE SAME ROUTE. OP.8246807. (2) MKWANA MELFORD MALINGE MM ID NO 5003115649088. (3) DISTRICT: WYNBERG. POSTAL ADDRESS: NY 74 - NO.4, GUGULETU, 7750 C/O BLOSSOM DYAKOPU 9630 DYAKALASHE STREET, LOWER CROSS ROADS, PHILLIPI, 7785. (4) NEW APPLICATION. (5) 1 X 14 PASSENGERS. (6) THE CONVEYANCE OF TAXI PASSENGERS. (7) AUTHORITY: C16.GUGULETU - CAPE TOWN -------FROM EYONA TAXI RANK AT GUGULETU, RIGHT INTO NY 1, LEFT INTO KLIPFONTEIN

ROAD, RIGHT INTO DUINEFONTEIN ROAD, LEFT INTO N2 WHICH BECOMES SETTLERS

WAY, ALONG EASTERN BOULEVARD, LEFT INTO OSWALD PIROW ROAD, RIGHT TO TOP DECK CAPE TOWN RAILWAY STATION AND RETURN ALONG THE SAME ROUTE. D16.GUGULETU - CAPE TOWN _____ FROM TAXI RANK AT EYONA GUGULETU, RIGHT INTO NY1, LEFT INTO KLIPFONTEIN ROAD, INTO DURBAN ROAD, INTO ST PETERS ROAD, RIGHT INTO MAIN ROAD MOWBRAY, ALONG MAIN ROAD WHICH BECOMES VICTORIA ROAD, WHICH BECOMES SIR LOWRY ROAD, RIGHT INTO OSWALD PIROW STREET, LEFT INTO TOP DECK CAPE TOWN RAILWAY STATION CAPE TOWN AND RETURN ALONG THE SAME ROUTE. K36.GUGULETU - KILLARNEY ------FROM EYONA TAXI RANK, RIGHT INTO NY1, LEFT INTO KLIPFONTEIN ROAD, RIGHT INTO DUINEFONTEIN ROAD, LEFT INTO N2, RIGHT INTO VANGUARD DRIVE, RIGHT INTO VIKING WAY, LEFT INTO SHOWGROUND AVENUE AND DROP-OFF, BACK TO SHOWGROUND AVENUE, RIGHT INTO VIKING WAY, RIGHT INTO VANGUARD DRIVE, JOIN AND CONTINUE WITH N7, LEFT BOSMANSDAMWEG, LEFT INTO CENTURY AVENUE AND DROP-OFF AT RATANGA JUNCTION, RETURN BACK TO CENTURY AVENUE JOIN AND PROCEED WITH MONTAGUE DRIVE, RIGHT AT KOEBERG ROAD, LEFT INTO BLAAUWBERG, PROCEED ALONG MARINE DRIVE TO MELKBOSSTRAND, PROCEED OVER THE R27, WEST COAST ROAD TO Ν7, RIGHT INTO N7, ALONG N7 TO POTSDAM ROAD, RIGHT INTO POTSDAM ROAD, ALONG POTSDAM ROAD TO TAXI RANK AT KILLARNEY AND RETURN FROM KILLARNEY RIGHT KOEBERG ROAD, LEFT PLATTEKLOOF ROAD, RIGHT N7 CONTINUE AND JOIN VANGUARD DRIVE, LEFT N2, LEFT DUINEFONTEIN, RIGHT NY1, LEFT NY108, RIGHT NY6, LEFT NY5, RIGHT NY78, RIGHT INTO NY3A, RIGHT INTO NY1, RIGHT INTO EYONA RANK. J80.GUGULETU - KILLARNEY VIA MELKBOSSTRAND _____ FROM EYONA RANK GUGULETU, RIGHT INTO NY1, LEFT INTO NY108, RIGHT INTO DUINEFONTEIN, LEFT INTO N2, RIGHT INTO VANGUARD DRIVE, LEFT INTO BOSMANSDAM ROAD, RIGHT INTO MONTAGUE DRIVE, RIGHT INTO KOEBERG ROAD, LEFT INTO BLAAUWBERG ROAD, RIGHT INTO MARINE DRIVE TO BLUE PETER HOTEL, BLAAUWBERG PROCEED ALONG MARINE DRIVE WHICH BECOMES OTTO DU PLESSIS DRIVE TO MELKBOSSTRAND, PROCEED OVER THE R27 WEST COAST ROAD TO N7, TURN RIGHT AT Ν7 ALONG N7 TO POTSDAM ROAD, RIGHT INTO POTSDAM ROAD TO TAXI RANK AT KILLARNEY AND RETURN ALONG THE SAME ROUTE. M74.GUGULETU - MOWBRAY _____ FROM TAXI RANK AT EYONA, RIGHT INTO NY1, LEFT INTO KLIPFONTEIN ROAD, ALONG KLIPFONTEIN ROAD WHICH BECOMES DURBAN ROAD INTO PETERS ROAD AT THE EASTERN SIDE OF MOWBRAY AND RETURN. P65.GUGULETU - ATHLONE _____ FROM GUGULETU EYONA TAXI RANK, RIGHT INTO NY1, LEFT INTO NY108, WHICH BECOMES KLIPFONTEIN ROAD, TURN RIGHT INTO DOBSON STREET, INTO ATHLONE AND RETURN THE SAME ROUTE. OP.8246808. (2) WALLACE MICHAEL M ID NO 6610305070088. (3) DISTRICT:

WYNBERG. POSTAL ADDRESS: NY 71 NO 53, GUGULETU, 7750 C/O BLOSSOM DYAKOPU

9630 DYAKALASHE STREET, LOWER CROSS ROADS, PHILLIPI, 7785. (4) NEW APPLICATION. (5) 1 X 14 PASSENGERS. (6) THE CONVEYANCE OF TAXI PASSENGERS. (7) AUTHORITY: M74.GUGULETU - MOWBRAY _____ FROM TAXI RANK AT EYONA, RIGHT INTO NY1, LEFT INTO KLIPFONTEIN ROAD, ALONG KLIPFONTEIN ROAD WHICH BECOMES DURBAN ROAD INTO PETERS ROAD AT THE EASTERN SIDE OF MOWBRAY AND RETURN. P65.GUGULETU - ATHLONE _____ FROM GUGULETU EYONA TAXI RANK, RIGHT INTO NY1, LEFT INTO NY108, WHICH BECOMES KLIPFONTEIN ROAD, TURN RIGHT INTO DOBSON STREET, INTO ATHLONE AND RETURN THE SAME ROUTE. OP.8246809. (2) MBEWU ANDILE JUNIOR AJ ID NO 6606275583084. (3) DISTRICT: WYNBERG. POSTAL ADDRESS: 706 KOORNHOFSTREET, NEW CROSS ROADS, 7750 C/O BLOSSOM DYAKOPU 9630 DYAKALASHE STREET, LOWER CROSS ROADS, PHILLIPI, 7785. (4) NEW APPLICATION. (5) 1 X 14 PASSENGERS. (6) THE CONVEYANCE OF TAXI PASSENGERS. (7) AUTHORITY: 6.GUGULETU - SEA POINT _____ FROM EYONA TAXI RANK AT GUGULETU, RIGHT INTO NY 1, LEFT INTO NY 3, LEFT INTO NY 78, BACK INTO NY 3, LEFT INTO NY 1, LEFT INTO NY 75, RIGHT INTO NΥ 72, RIGHT INTO LANSDOWNE ROAD, RIGHT INTO DUINEFONTEIN ROAD, LEFT INTO SETTLERS WAY, ALONG EASTERN BOULEVARD, LEFT INTO OSWALD PIROW ROAD, RIGHT TO DROP -OFF AT TOP DECK CAPE TOWN RAILWAY STATION, LEFT INTO OSWALD PIROW ROAD, LEFT INTO HERTZOG BOULEVARD, LEFT INTO HEERENGRACHT, RIGHT INTO STRAND STREET, RIGHT INTO CHIAPPINI STREET, LEFT INTO SOMERSET ROAD, ALONG SOMERSET ROAD WHICH BECOMES MAIN ROAD TO REGENT STREET SEA POINT (DROP-OFF ONLY) AND RETURN ALONG THE SAME ROUTE SUBJECT TO THE CONDITION THAT PASSENGERS MAY ONLY BE PICKED UP ON THE RETURN JOURNEY AT TOP DECK CAPE TOWN RAILWAY STATION. D16.GUGULETU - CAPE TOWN _____ FROM TAXI RANK AT EYONA GUGULETU, RIGHT INTO NY1, LEFT INTO KLIPFONTEIN ROAD, INTO DURBAN ROAD, INTO ST PETERS ROAD, RIGHT INTO MAIN ROAD MOWBRAY, ALONG MAIN ROAD WHICH BECOMES VICTORIA ROAD, WHICH BECOMES SIR LOWRY ROAD, RIGHT INTO OSWALD PIROW STREET, LEFT INTO TOP DECK CAPE TOWN RAILWAY STATION CAPE TOWN AND RETURN ALONG THE SAME ROUTE. K36.GUGULETU - KILLARNEY _____ FROM EYONA TAXI RANK, RIGHT INTO NY1, LEFT INTO KLIPFONTEIN ROAD, RIGHT INTO DUINEFONTEIN ROAD, LEFT INTO N2, RIGHT INTO VANGUARD DRIVE, RIGHT INTO VIKING WAY, LEFT INTO SHOWGROUND AVENUE AND DROP-OFF, BACK TO SHOWGROUND AVENUE, RIGHT INTO VIKING WAY, RIGHT INTO VANGUARD DRIVE, JOIN AND CONTINUE WITH N7, LEFT BOSMANSDAMWEG, LEFT INTO CENTURY AVENUE AND DROP-OFF AT RATANGA JUNCTION, RETURN BACK TO CENTURY AVENUE JOIN AND PROCEED WITH

MONTAGUE DRIVE, RIGHT AT KOEBERG ROAD, LEFT INTO BLAAUWBERG, PROCEED ALONG MARINE DRIVE TO MELKBOSSTRAND, PROCEED OVER THE R27, WEST COAST ROAD TO Ν7, RIGHT INTO N7, ALONG N7 TO POTSDAM ROAD, RIGHT INTO POTSDAM ROAD, ALONG POTSDAM ROAD TO TAXI RANK AT KILLARNEY AND RETURN FROM KILLARNEY RIGHT KOEBERG ROAD, LEFT PLATTEKLOOF ROAD, RIGHT N7 CONTINUE AND JOIN VANGUARD DRIVE, LEFT N2, LEFT DUINEFONTEIN, RIGHT NY1, LEFT NY108, RIGHT NY6, LEFT NY5, RIGHT NY78, RIGHT INTO NY3A, RIGHT INTO NY1, RIGHT INTO EYONA RANK J80.GUGULETU - KILLARNEY VIA MELKBOSSTRAND _____ FROM EYONA RANK GUGULETU, RIGHT INTO NY1, LEFT INTO NY108, RIGHT INTO DUINEFONTEIN, LEFT INTO N2, RIGHT INTO VANGUARD DRIVE, LEFT INTO BOSMANSDAM ROAD, RIGHT INTO MONTAGUE DRIVE, RIGHT INTO KOEBERG ROAD, LEFT INTO BLAAUWBERG ROAD, RIGHT INTO MARINE DRIVE TO BLUE PETER HOTEL, BLAAUWBERG PROCEED ALONG MARINE DRIVE WHICH BECOMES OTTO DU PLESSIS DRIVE TO MELKBOSSTRAND, PROCEED OVER THE R27 WEST COAST ROAD TO N7, TURN RIGHT AT N7ALONG N7 TO POTSDAM ROAD, RIGHT INTO POTSDAM ROAD TO TAXI RANK AT KILLARNEY AND RETURN ALONG THE SAME ROUTE. C16.GUGULETU - CAPE TOWN _____ FROM EYONA TAXI RANK AT GUGULETU, RIGHT INTO NY 1, LEFT INTO KLIPFONTEIN ROAD, RIGHT INTO DUINEFONTEIN ROAD, LEFT INTO N2 WHICH BECOMES SETTLERS WAY, ALONG EASTERN BOULEVARD, LEFT INTO OSWALD PIROW ROAD, RIGHT TO TOP DECK CAPE TOWN RAILWAY STATION AND RETURN ALONG THE SAME ROUTE. M74.GUGULETU - MOWBRAY _____ FROM TAXI RANK AT EYONA, RIGHT INTO NY1, LEFT INTO KLIPFONTEIN ROAD, ALONG KLIPFONTEIN ROAD WHICH BECOMES DURBAN ROAD INTO PETERS ROAD AT THE EASTERN SIDE OF MOWBRAY AND RETURN. P65.GUGULETU - ATHLONE _____ FROM GUGULETU EYONA TAXI RANK, RIGHT INTO NY1, LEFT INTO NY108, WHICH BECOMES KLIPFONTEIN ROAD, TURN RIGHT INTO DOBSON STREET, INTO ATHLONE AND RETURN THE SAME ROUTE. OP.8246810. (2) MANTANGA LUTHANDO L ID NO 7104015423083. (3) DISTRICT: WYNBERG. POSTAL ADDRESS: NY 56, NO 115, GUGULETU, 7750 C/O BLOSSOM DYAKOPU 9630 DYAKALASHE STREET, LOWER CROSS ROADS, PHILLIPI, 7785. (4) NEW APPLICATION. (5) 1 X 14 PASSENGERS. (6) THE CONVEYANCE OF TAXI PASSENGERS. (7) AUTHORITY: M74.GUGULETU - MOWBRAY _____ FROM TAXI RANK AT EYONA, RIGHT INTO NY1, LEFT INTO KLIPFONTEIN ROAD, ALONG KLIPFONTEIN ROAD WHICH BECOMES DURBAN ROAD INTO PETERS ROAD AT THE EASTERN SIDE OF MOWBRAY AND RETURN. P65.GUGULETU - ATHLONE _____ FROM GUGULETU EYONA TAXI RANK, RIGHT INTO NY1, LEFT INTO NY108, WHICH BECOMES KLIPFONTEIN ROAD, TURN RIGHT INTO DOBSON STREET, INTO ATHLONE AND

RETURN THE SAME ROUTE.

OP.8246811. (2) NGQONGWA Z H ZH ID NO 6803235901080. (3) DISTRICT: WYNBERG. POSTAL ADDRESS: NY20, NO 14, GUGULETU, 7950 C/O BLOSSOM DYAKOPU 9630 DYAKALASHE STREET, LOWER CROSS ROADS, PHILLIPI, 7785. (4) NEW APPLICATION. (5) 1 X 14 PASSENGERS. (6) THE CONVEYANCE OF TAXI PASSENGERS. (7) AUTHORITY: E43.SAMORA MACHEL - CAPE TOWN FROM SAMORA MACHEL, INTO CHRIS HANI CRESCENT, RIGHT INTO OLIVER THAMBO DRIVE, RIGHT INTO VANGUARD DRIVE, LEFT ONTO N2, ALONG N2 WHICH BECOMES SETTLERS WAY, WHICH BECOMES EASTERN BOULEVARD, LEFT INTO OSWALD PIROW STREET, RIGHT ONTO TOP DECK CAPE TOWN RAILWAY STATION CAPE TOWN AND RETURN ALONG THE SAME ROUTE SUBJECT TO THE CONDITION THAT ON THE FORWARD JOURNEY NO PASSENGERS ARE PICKED -UP AFTER LEAVING SAMORA MACHEL AND ON THE RETURN JOURNEY NO PASSENGERS ARE DROPPED -OFF BEFORE REACHING SAMORA MACHEL. OP.8246812. (2) NYANISO MOBERG M ID NO 5108115597086. (3) DISTRICT: WYNBERG. POSTAL ADDRESS: KHAYELITSHA KHAYELITSHA, 7784. (4) NEW APPLICATION. (5) 1 X 15 PASSENGERS. (6) THE CONVEYANCE OF TAXI PASSENGERS. (7) AUTHORITY: OP.8246813. (2) XAKI NDODANA LIVINGSTONE NL ID NO 5703156050084. (3) DISTRICT: WYNBERG. POSTAL ADDRESS: J 3261, NYANGA EAST HOSTEL, NYANGA EAST, 7750 C/O BLOSSOM DYAKOPU 9630 DYAKALASHE STREET, LOWER CROSS ROADS, PHILLIPI, 7785. (4) NEW APPLICATION. (5) 1 X 14 PASSENGERS. (6) THE CONVEYANCE OF TAXI PASSENGERS. (7) AUTHORITY: D16.GGUGLETU - CAPE TOWN _____ FROM TAXI RANK AT EYONA GUGULETU, RIGHT INTO NY1, LEFT INTO KLIPFONTEIN ROAD, INTO DURBAN ROAD, INTO ST PETERS ROAD, RIGHT INTO MAIN ROAD MOWBRAY, ALONG MAIN ROAD WHICH BECOMES VICTORIA ROAD, WHICH BECOMES SIR LOWRY ROAD, RIGHT INTO OSWALD PIROW STREET, LEFT INTO TOP DECK CAPE TOWN RAILWAY STATION CAPE TOWN AND RETURN ALONG THE SAME ROUTE. K36.GUGULETU - KILLARNEY _____ FROM EYONA TAXI RANK, RIGHT INTO NY1, LEFT INTO KLIPFONTEIN ROAD, RIGHT INTO DUINEFONTEIN ROAD, LEFT INTO N2, RIGHT INTO VANGUARD DRIVE, RIGHT INTO VIKING WAY, LEFT INTO SHOWGROUND AVENUE AND DROP-OFF, BACK TO SHOWGROUND AVENUE, RIGHT INTO VIKING WAY, RIGHT INTO VANGUARD DRIVE, JOIN AND CONTINUE WITH N7, LEFT BOSMANSDAMWEG, LEFT INTO CENTURY AVENUE AND DROP-OFF AT RATANGA JUNCTION, RETURN BACK TO CENTURY AVENUE JOIN AND PROCEED WITH MONTAGUE DRIVE, RIGHT AT KOEBERG ROAD, LEFT INTO BLAAUWBERG, PROCEED ALONG MARINE DRIVE TO MELKBOSSTRAND, PROCEED OVER THE R27, WEST COAST ROAD TO Ν7, RIGHT INTO N7, ALONG N7 TO POTSDAM ROAD, RIGHT INTO POTSDAM ROAD, ALONG POTSDAM ROAD TO TAXI RANK AT KILLARNEY AND RETURN FROM KILLARNEY RIGHT KOEBERG ROAD, LEFT PLATTEKLOOF ROAD, RIGHT N7 CONTINUE AND JOIN VANGUARD DRIVE, LEFT N2, LEFT DUINEFONTEIN, RIGHT NY1, LEFT NY108, RIGHT NY6, LEFT NY5, RIGHT NY78, RIGHT INTO NY3A, RIGHT INTO NY1, RIGHT INTO EYONA RANK. J80.GUGULETU - KILLARNEY VIA MELKBOSSTRAND _____

FROM EYONA RANK GUGULETU, RIGHT INTO NY1, LEFT INTO NY108, RIGHT INTO DUINEFONTEIN, LEFT INTO N2, RIGHT INTO VANGUARD DRIVE, LEFT INTO BOSMANSDAM ROAD, RIGHT INTO MONTAGUE DRIVE, RIGHT INTO KOEBERG ROAD, LEFT INTO BLAAUWBERG ROAD, RIGHT INTO MARINE DRIVE TO BLUE PETER HOTEL, BLAAUWBERG PROCEED ALONG MARINE DRIVE WHICH BECOMES OTTO DU PLESSIS DRIVE TO MELKBOSSTRAND, PROCEED OVER THE R27 WEST COAST ROAD TO N7, TURN RIGHT AT Ν7 ALONG N7 TO POTSDAM ROAD, RIGHT INTO POTSDAM ROAD TO TAXI RANK AT KILLARNEY AND RETURN ALONG THE SAME ROUTE. C16.GUGULETU - CAPE TOWN _____ FROM EYONA TAXI RANK AT GUGULETU, RIGHT INTO NY 1, LEFT INTO KLIPFONTEIN ROAD, RIGHT INTO DUINEFONTEIN ROAD, LEFT INTO N2 WHICH BECOMES SETTLERS WAY, ALONG EASTERN BOULEVARD, LEFT INTO OSWALD PIROW ROAD, RIGHT TO TOP DECK CAPE TOWN RAILWAY STATION AND RETURN ALONG THE SAME ROUTE. M74.GUGULETU - MOWBRAY _____ FROM TAXI RANK AT EYONA, RIGHT INTO NY1, LEFT INTO KLIPFONTEIN ROAD, ALONG KLIPFONTEIN ROAD WHICH BECOMES DURBAN ROAD INTO PETERS ROAD AT THE EASTERN SIDE OF MOWBRAY AND RETURN. P65.GUGULETU - ATHLONE _____ FROM GUGULETU EYONA TAXI RANK, RIGHT INTO NY1, LEFT INTO NY108, WHICH BECOMES KLIPFONTEIN ROAD, TURN RIGHT INTO DOBSON STREET, INTO ATHLONE AND RETURN THE SAME ROUTE. OP.8246816. (2) NTENGENTO ALFRED A ID NO 6206155837088. (3) DISTRICT: WYNBERG. POSTAL ADDRESS: GG TOWN NO:5, K/LITSHA, 7785 C/O BLOSSOM DYAKOPU 9630 DYAKALASHE STREET, LOWER CROSS ROADS, PHILLIPI, 7785. (4) NEW APPLICATION. (5) 1 X 14 PASSENGERS. (6) THE CONVEYANCE OF TAXI PASSENGERS. (7) AUTHORITY: D16.GUGULETU - CAPE TOWN _____ FROM TAXI RANK AT EYONA GUGULETU, RIGHT INTO NY1, LEFT INTO KLIPFONTEIN ROAD, INTO DURBAN ROAD, INTO ST PETERS ROAD, RIGHT INTO MAIN ROAD MOWBRAY, ALONG MAIN ROAD WHICH BECOMES VICTORIA ROAD, WHICH BECOMES SIR LOWRY ROAD. RIGHT INTO OSWALD PIROW STREET, LEFT INTO TOP DECK CAPE TOWN RAILWAY STATION CAPE TOWN AND RETURN ALONG THE SAME ROUTE. C16.GUGULETU - CAPE TOWN ------FROM EYONA TAXI RANK AT GUGULETU, RIGHT INTO NY 1, LEFT INTO KLIPFONTEIN ROAD, RIGHT INTO DUINEFONTEIN ROAD, LEFT INTO N2 WHICH BECOMES SETTLERS WAY, ALONG EASTERN BOULEVARD, LEFT INTO OSWALD PIROW ROAD, RIGHT TO TOP DECK CAPE TOWN RAILWAY STATION AND RETURN ALONG THE SAME ROUTE. OP.8246817. (2) NKOSI M N MN ID NO 5808075822081. (3) DISTRICT: WYNBERG. POSTAL ADDRESS: 10420 NKABESUNAYI STREET, ISLAND LOWER CROSS ROADS, PHILLIPI EAST, 7752 C/O BLOSSOM DYAKOPU 9630 DYAKALASHE STREET, LOWER CROSS ROADS, PHILLIPI, 7785. (4) NEW APPLICATION. (5) 1 X 14 PASSENGERS. (6) THE CONVEYANCE OF TAXI PASSENGERS. (7) AUTHORITY: M74.GUGULETU - MOWBRAY _____

FROM TAXI RANK AT EYONA, RIGHT INTO NY1, LEFT INTO KLIPFONTEIN ROAD, ALONG KLIPFONTEIN ROAD WHICH BECOMES DURBAN ROAD INTO PETERS ROAD AT THE EASTERN SIDE OF MOWBRAY AND RETURN. P65.GUGULETU - ATHLONE _____ FROM GUGULETU EYONA TAXI RANK, RIGHT INTO NY1, LEFT INTO NY108, WHICH BECOMES KLIPFONTEIN ROAD, TURN RIGHT INTO DOBSON STREET, INTO ATHLONE AND RETURN THE SAME ROUTE. J80.GUGULETU - KILLARNEY VIA MELKBOSSTRAND ------FROM EYONA RANK GUGULETU, RIGHT INTO NY1, LEFT INTO NY108, RIGHT INTO DUINEFONTEIN, LEFT INTO N2, RIGHT INTO VANGUARD DRIVE, LEFT INTO BOSMANSDAM ROAD, RIGHT INTO MONTAGUE DRIVE, RIGHT INTO KOEBERG ROAD, LEFT INTO BLAAUWBERG ROAD, RIGHT INTO MARINE DRIVE TO BLUE PETER HOTEL, BLAAUWBERG PROCEED ALONG MARINE DRIVE WHICH BECOMES OTTO DU PLESSIS DRIVE TO MELKBOSSTRAND, PROCEED OVER THE R27 WEST COAST ROAD TO N7, TURN RIGHT AT Ν7 ALONG N7 TO POTSDAM ROAD, RIGHT INTO POTSDAM ROAD TO TAXI RANK AT KILLARNEY AND RETURN ALONG THE SAME ROUTE. K36.GUGULETU - KILLARNEY _____ FROM EYONA TAXI RANK, RIGHT INTO NY1, LEFT INTO KLIPFONTEIN ROAD, RIGHT INTO DUINEFONTEIN ROAD, LEFT INTO N2, RIGHT INTO VANGUARD DRIVE, RIGHT TNTO VIKING WAY, LEFT INTO SHOWGROUND AVENUE AND DROP-OFF, BACK TO SHOWGROUND AVENUE, RIGHT INTO VIKING WAY, RIGHT INTO VANGUARD DRIVE, JOIN AND CONTINUE WITH N7, LEFT BOSMANSDAMWEG, LEFT INTO CENTURY AVENUE AND DROP-OFF AT RATANGA JUNCTION, RETURN BACK TO CENTURY AVENUE JOIN AND PROCEED WITH MONTAGUE DRIVE, RIGHT AT KOEBERG ROAD, LEFT INTO BLAAUWBERG, PROCEED ALONG MARINE DRIVE TO MELKBOSSTRAND, PROCEED OVER THE R27, WEST COAST ROAD TO Ν7, RIGHT INTO N7, ALONG N7 TO POTSDAM ROAD, RIGHT INTO POTSDAM ROAD, ALONG POTSDAM ROAD TO TAXI RANK AT KILLARNEY AND RETURN FROM KILLARNEY RIGHT KOEBERG ROAD, LEFT PLATTEKLOOF ROAD, RIGHT N7 CONTINUE AND JOIN VANGUARD DRIVE, LEFT N2, LEFT DUINEFONTEIN, RIGHT NY1, LEFT NY108, RIGHT NY6, LEFT NY5, RIGHT NY78, RIGHT INTO NY3A, RIGHT INTO NY1, RIGHT INTO EYONA RANK. D16.GUGULETU - CAPE TOWN _____ FROM TAXI RANK AT EYONA GUGULETU, RIGHT INTO NY1, LEFT INTO KLIPFONTEIN ROAD, INTO DURBAN ROAD, INTO ST PETERS ROAD, RIGHT INTO MAIN ROAD MOWBRAY, ALONG MAIN ROAD WHICH BECOMES VICTORIA ROAD, WHICH BECOMES SIR LOWRY ROAD, RIGHT INTO OSWALD PIROW STREET, LEFT INTO TOP DECK CAPE TOWN RAILWAY STATION CAPE TOWN AND RETURN ALONG THE SAME ROUTE. C16.GUGULETU - CAPE TOWN -------FROM EYONA TAXI RANK AT GUGULETU, RIGHT INTO NY 1, LEFT INTO KLIPFONTEIN

ROAD, RIGHT INTO DUINEFONTEIN ROAD, LEFT INTO N2 WHICH BECOMES SETTLERS WAY, ALONG EASTERN BOULEVARD, LEFT INTO OSWALD PIROW ROAD, RIGHT TO TOP DECK CAPE TOWN RAILWAY STATION AND RETURN ALONG THE SAME ROUTE.

OP.8246818. (2) KOSANI THEMBEKILE ALFRED TA ID NO 6811215730080. (3) DISTRICT: WYNBERG. POSTAL ADDRESS: NY 120 NO.18, NOMALUNGELO HOSTEL, GUGULETU, 7750 C/O BLOSSOM DYAKOPU 9630 DYAKALASHE STREET, LOWER CROSS ROADS, PHILLIPI, 7785. (4) NEW APPLICATION. (5) 1 X 14 PASSENGERS. (6) THE CONVEYANCE OF TAXI PASSENGERS. (7) AUTHORITY: D16.GUGULETU - CAPE TOWN _____ FROM TAXI RANK AT EYONA GUGULETU, RIGHT INTO NY1, LEFT INTO KLIPFONTEIN ROAD, INTO DURBAN ROAD, INTO ST PETERS ROAD, RIGHT INTO MAIN ROAD MOWBRAY, ALONG MAIN ROAD WHICH BECOMES VICTORIA ROAD, WHICH BECOMES SIR LOWRY ROAD, RIGHT INTO OSWALD PIROW STREET, LEFT INTO TOP DECK CAPE TOWN RAILWAY STATION CAPE TOWN AND RETURN ALONG THE SAME ROUTE. C16.GUGULETU - CAPE TOWN _____ FROM EYONA TAXI RANK AT GUGULETU, RIGHT INTO NY 1, LEFT INTO KLIPFONTEIN ROAD, RIGHT INTO DUINEFONTEIN ROAD, LEFT INTO N2 WHICH BECOMES SETTLERS WAY, ALONG EASTERN BOULEVARD, LEFT INTO OSWALD PIROW ROAD, RIGHT TO TOP DECK CAPE TOWN RAILWAY STATION AND RETURN ALONG THE SAME ROUTE. 6.GUGULETU - SEA POINT _____ FROM EYONA TAXI RANK AT GUGULETU, RIGHT INTO NY 1, LEFT INTO NY 3, LEFT INTO NY 78, BACK INTO NY 3, LEFT INTO NY 1, LEFT INTO NY 75, RIGHT INTO NΥ 72, RIGHT INTO LANSDOWNE ROAD, RIGHT INTO DUINEFONTEIN ROAD, LEFT INTO SETTLERS WAY, ALONG EASTERN BOULEVARD, LEFT INTO OSWALD PIROW ROAD, RIGHT TO DROP -OFF AT TOP DECK CAPE TOWN RAILWAY STATION, LEFT INTO OSWALD PIROW ROAD, LEFT INTO HERTZOG BOULEVARD, LEFT INTO HEERENGRACHT, RIGHT INTO STRAND STREET, RIGHT INTO CHIAPPINI STREET, LEFT INTO SOMERSET ROAD, ALONG. SOMERSET ROAD WHICH BECOMES MAIN ROAD TO REGENT STREET SEA POINT (DROP-OFF ONLY) AND RETURN ALONG THE SAME ROUTE SUBJECT TO THE CONDITION THAT PASSENGERS MAY ONLY BE PICKED UP ON THE RETURN JOURNEY AT TOP DECK CAPE TOWN RAILWAY STATION. OP.8246819. (2) MNAMATA CLARENCE MXOLISI CM ID NO 5810225872081. (3) DISTRICT: WYNBERG. POSTAL ADDRESS: 24 NORTH BARRACKS, BENNIE STREET, LANGA, 7455 C/O BLOSSOM DYAKOPU 9630 DYAKALASHE STREET, LOWER CROSS ROADS, PHILLIPI, 7785. (4) NEW APPLICATION. (5) 1 X 14 PASSENGERS. (6) THE CONVEYANCE OF TAXI PASSENGERS. (7) AUTHORITY: M74.GUGULETU - MOWBRAY _____ FROM TAXI RANK AT EYONA, RIGHT INTO NY1, LEFT INTO KLIPFONTEIN ROAD, ALONG KLIPFONTEIN ROAD WHICH BECOMES DURBAN ROAD INTO PETERS ROAD AT THE EASTERN SIDE OF MOWBRAY AND RETURN. P65.GUGULETU - ATHLONE _____ FROM GUGULETU EYONA TAXI RANK, RIGHT INTO NY1, LEFT INTO NY108, WHICH BECOMES KLIPFONTEIN ROAD, TURN RIGHT INTO DOBSON STREET, INTO ATHLONE AND RETURN THE SAME ROUTE. J80.GUGULETU - KILLARNEY VIA MELKBOSSTRAND -----

FROM EYONA RANK GUGULETU, RIGHT INTO NY1, LEFT INTO NY108, RIGHT INTO

DUINEFONTEIN, LEFT INTO N2, RIGHT INTO VANGUARD DRIVE, LEFT INTO BOSMANSDAM ROAD, RIGHT INTO MONTAGUE DRIVE, RIGHT INTO KOEBERG ROAD, LEFT INTO BLAAUWBERG ROAD, RIGHT INTO MARINE DRIVE TO BLUE PETER HOTEL, BLAAUWBERG PROCEED ALONG MARINE DRIVE WHICH BECOMES OTTO DU PLESSIS DRIVE TO MELKBOSSTRAND, PROCEED OVER THE R27 WEST COAST ROAD TO N7, TURN RIGHT AT Ν7 ALONG N7 TO POTSDAM ROAD, RIGHT INTO POTSDAM ROAD TO TAXI RANK AT KILLARNEY AND RETURN ALONG THE SAME ROUTE. K36.GUGULETU - KILLARNEY _____ FROM EYONA TAXI RANK, RIGHT INTO NY1, LEFT INTO KLIPFONTEIN ROAD, RIGHT INTO DUINEFONTEIN ROAD, LEFT INTO N2, RIGHT INTO VANGUARD DRIVE, RIGHT INTO VIKING WAY, LEFT INTO SHOWGROUND AVENUE AND DROP-OFF, BACK TO SHOWGROUND AVENUE, RIGHT INTO VIKING WAY, RIGHT INTO VANGUARD DRIVE, JOIN AND CONTINUE WITH N7, LEFT BOSMANSDAMWEG, LEFT INTO CENTURY AVENUE AND DROP-OFF AT RATANGA JUNCTION, RETURN BACK TO CENTURY AVENUE JOIN AND PROCEED WITH MONTAGUE DRIVE, RIGHT AT KOEBERG ROAD, LEFT INTO BLAAUWBERG, PROCEED ALONG MARINE DRIVE TO MELKBOSSTRAND, PROCEED OVER THE R27, WEST COAST ROAD TO Ν7, RIGHT INTO N7, ALONG N7 TO POTSDAM ROAD, RIGHT INTO POTSDAM ROAD, ALONG POTSDAM ROAD TO TAXI RANK AT KILLARNEY AND RETURN FROM KILLARNEY RIGHT KOEBERG ROAD, LEFT PLATTEKLOOF ROAD, RIGHT N7 CONTINUE AND JOIN VANGUARD DRIVE, LEFT N2, LEFT DUINEFONTEIN, RIGHT NY1, LEFT NY108, RIGHT NY6, LEFT NY5, RIGHT NY78, RIGHT INTO NY3A, RIGHT INTO NY1, RIGHT INTO EYONA RANK. OP.8246820. (2) DUDA MCEDISI ERIC ME ID NO 6504215334082. (3) DISTRICT: WYNBERG. POSTAL ADDRESS: NO 17 UNFIELD ROAD, THE LEAGUES, MITCHELL'S PLAIN, 7785 C/O BLOSSOM DYAKOPU 9630 DYAKALASHE STREET, LOWER CROSS ROADS, PHILLIPI, 7785. (4) NEW APPLICATION. (5) 1 X 14 PASSENGERS. (6) THE CONVEYANCE OF TAXI PASSENGERS. (7) AUTHORITY: M74.GUGULETU- MOWBRAY _____ FROM TAXI RANK AT EYONA, RIGHT INTO NY1, LEFT INTO KLIPFONTEIN ROAD, ALONG KLIPFONTEIN ROAD WHICH BECOMES DURBAN ROAD INTO PETERS ROAD AT THE EASTERN SIDE OF MOWBRAY AND RETURN. P65.GUGULETU - ATHLONE _____ FROM GUGULETU EYONA TAXI RANK, RIGHT INTO NY1, LEFT INTO NY108, WHICH BECOMES KLIPFONTEIN ROAD, TURN RIGHT INTO DOBSON STREET, INTO ATHLONE AND RETURN THE SAME ROUTE. OP.8246821. (2) VANQA CYNTHIA NOMAKAYA CN ID NO 6204010731083. (3) DISTRICT: WYNBERG. POSTAL ADDRESS: SITE C, KHAYELITSHA, KHAYELITSHA, 7784. (4) NEW APPLICATION. (5) 1 X 15 PASSENGERS. (6) THE CONVEYANCE OF TAXI PASSENGERS. (7) AUTHORITY: OP.8246824. (2) NKOMONYE M ID NO 5806165816088. (3) DISTRICT: BELLVILLE. POSTAL ADDRESS: 16 NAUDE STREET, KTC, GUGULETU, 7750. (4) NEW

APPLICATION. (5) 1 X 15 PASSENGERS. (6) THE CONVEYANCE OF OTHER. (7) AUTHORITY:

CHARTER SERVICE

No. 35418 273

FROM PICK UP POINTS WITHIN A RADIUS OF 35 KM FROM PLACE OF BUSINESS SITUATED AT 65 STOW WAY, STATFORD GREEN, KRAAIFONTEIN TO POINTS WITHIN THE REPUBLIC OF SOUTH AFRICA AND RETURN. OP.8246825. (2) BETTINA SHUTTLE SERVICES ID NO 200811567023. (3) DISTRICT: STELLENBOSCH. POSTAL ADDRESS: MAROEL SINGLEL 41, THE RIDGE, STELLENBOSCH, 7600. (4) NEW APPLICATION. (5) 1 X 4 PASSENGERS. (6) THE CONVEYANCE OF TOURISTS. (7) AUTHORITY: TOURIST SERVICE _____ FROM PICK UP POINTS WITHIN A RADIUS OF 30 KM FROM PLACE OF BUSINESS AT 41 MAROELA SINGEL, THE RIDGE, STELLENBOSCH TO POINTS WITHIN THE WESTERN CAPE AND RETURN. CHARTER SERVICE _____ FROM PICK UP POINT WITHIN A RADIUS OF 30 KM FROM PLACE OF BUSINESS AT 41 MAROELA SINGEL, THE RIDGE, STELLENBOSCH TO POINTS WITHIN THE WESTERN CAPE AND RETURN. OP.8246831. (2) SALIE EBRAHIEMA E ID NO 6804035104081. (3) DISTRICT: WYNBERG. POSTAL ADDRESS: 67 SECOND AVENUE, RETREAT, 7945. (4) NEW APPLICATION. (5) 1 X 35 PASSENGERS. (6) THE CONVEYANCE OF OTHER. (7) AUTHORITY: CHARTER SERVICE _____ FROM PLACE OF BUSINESS WITHIN A RADIUS OF 35 KM IN THE RSA AND RETURN. OP.8246832. (2) SALIE EBRAHIEMA E ID NO 6804035104081. (3) DISTRICT: WYNBERG. POSTAL ADDRESS: 67 SECOND AVENUE, RETREAT, 7945. (4) NEW APPLICATION. (5) 1 X 35 PASSENGERS. (6) THE CONVEYANCE OF OTHER. (7) AUTHORITY: CHARTER SERVICE _____ FROM PLACE OF BUSINESS WITHIN A RADIUS OF 35 KM IN THE REPUBLIC OF SOUTH AFRICA AND RETURN. OP.8246834. (2) SALIE EBRAHIEMA E ID NO 6804035104081. (3) DISTRICT: WYNBERG. POSTAL ADDRESS: 67 SECOND AVENUE, RETREAT, 7945. (4) NEW APPLICATION. (5) 1 X 16 PASSENGERS. (6) THE CONVEYANCE OF OTHER. (7) AUTHORITY: CHARTER SERVICE _____ FROM PLACE OF BUSINESS WITHIN A RADIUS OF 35 KM IN THE REPUBLIC OF SOUTH AFRICA AND RETURN. OP.8246835. (2) SALIE EBRAHIEMA E ID NO 6804035104081. (3) DISTRICT: WYNBERG. POSTAL ADDRESS: 67 SECOND AVENUE, RETREAT, 7945. (4) NEW APPLICATION. (5) 1 X 16 PASSENGERS. (6) THE CONVEYANCE OF OTHER. (7) AUTHORITY: CHARTER SERVICE _____ FROM PLACE OF BUSINESS WITHIN A RADIUS OF 35 KM IN THE RSA AND RETURN. OP.8246836. (2) SALIE EBRAHIEMA E ID NO 6804035104081. (3) DISTRICT:

WYNBERG. POSTAL ADDRESS: 67 SECOND AVENUE, RETREAT, 7945. (4) NEW

274 No. 35418

APPLICATION. (5) 1 X 16 PASSENGERS. (6) THE CONVEYANCE OF OTHER. (7) AUTHORITY: CHARTER SERVICE _____ FROM PLACE OF BUSINESS WITHIN A RADIUS OF 35 KM IN THE REPUBLIC OF SOUTH AFRICA AND RETURN. OP.8246839. (2) SENENE BONGANI B ID NO 7601056374083. (3) DISTRICT: WYNBERG. POSTAL ADDRESS: 7 FICUS STREET, WESTLAKE, RETREAT, 7945. (4) NEW APPLICATION. (5) 1 X 15 PASSENGERS. (6) THE CONVEYANCE OF OTHER. (7) AUTHORITY: CHARTER SERVICE _____ FROM PICK UP POINS SITUATED WITHIN A RADIUS OF 35 KM FROM PLACE OF BUSINESS SITUATED AT NO 7 FICUS STREET, WEST LAKE, RETREAT TO POINTS WITHIN THE RSA AND RETURN. OP.8246840. (2) ABRAHAMS AZIZA A ID NO 6110100215087. (3) DISTRICT: WYNBERG. POSTAL ADDRESS: 182 VYGIEKRAAL, PRIMROSE PARK, ATHLONE, 7764. (4) NEW APPLICATION. (5) 1 X 13 PASSENGERS. (6) THE CONVEYANCE OF OTHER. (7) AUTHORITY: CHARTER SERVICE _____ FROM PICK UP POINTS WITHIN A RADIUS OF 5 KM FROM PLACE OF BUSINESS SITUATED AT 182 VYGEKRAAL ROAD, PRIMROSE PARK, ATHLONE TO POINTS WITHIN THE RSA AND RETURN. OP.8246841. (2) MAYALO ZOLA BRIAN ZB ID NO 7105155955081. (3) DISTRICT: VREDENBURG. POSTAL ADDRESS: 42 MBANZI STR., VRENDENBURG, 7380. (4) CHANGE OF PARTICULARS, PERMIT NO. 1787820/1 FROM MAYALO ZOLA BRIAN ZB (15 X PASSENGERS, DISTRICT: VREDENBURG). (5) 1 X 15 PASSENGERS. (6) THE CONVEYANCE OF TAXI PASSENGERS. (7) AUTHORITY: Permit No. 1787820/1 H89 VREDENBURG - LANGEBAAN _____ VANAF TAXI STAANPLEK TE VREDENBURG, LINKS IN STEPHENSTRAAT, REGS IN HOFOWEG TOT BY R45, REGS NA SPOORNET HOOFKWARTIERE, LINKS OP R27, REGS OP M233 NA DIE MUNISIPALE WOONGEBIEDE TE LANGEBAAN EN TERUG OOR DIELSELFDE ROETE. 928 VREDENBURG - ONGEGUND _____ VANAF TAXI STAANPLEK TE JAKOB SADIESTRAAT VREDENBURG, LINKS IN SALDANHAWEG, LINKS IN KOOTJIESKLOOFSTRAAT NA LOUWVILLE, REGS IN BREGSIGSTRAAT, LINKS ΙN HOUTKAPPERSTRAAT, LINKS IN VINKSTRAAT, TOT BY SELFBOU SKEMA WOON-GEBIED ΤN PETRUS MEYER RYLAAN, LINKS IN KOOJIESKLOOFSTRAAT, REGS IN SUIKERBOSLAAN TOT BY SPOORNET WOONBUURT, REGS IN PETUNIASTRAAT TOT BY NAMAKWA SANDS WOONBUURT, IN LUPINESTRAAT, TERUG IN PETUNIASTTRAAT, REGS IN ERIKAWEG, REGS IN ANAMONESTRAAT, REGS IN R45, REGS NA ONGEGUND WOONGEBIED EN TERUG OOR DIESELFDE ROETE.

855 VREDENBURG - SALDANHA HAWE _____ VANAF TAXI STAANPLEK TE JAKOB SADIESTRAAT VREDENBURG, LINKS IN STEPHENSTRAAT, REGS IN SALDANHAWEG, LINKS IN R79, LANGS R79, REGS IN PAD NA HAWE SALDANHA EN TERUG OOR DIESELFDE ROETE. THE FOLLOWING CONDITIONS WILL BE IMPOSED ON THIS MINIBUS-TAXI OPERATING LICENCE IN TERMS OF SECTION 57(5) OF THE NLTA: A) THAT THE VEHICLE LINKED TO THE OPERATING LICENCE, WHILST IN A PUBLIC TRANSPORT FACILITY IS OPERATED IN ACCORDANCE WITH THE MANAGEMENT PRACTICES AND OR REGULATIONS THAT THE MUNICIPALITY HAS PUT IN PLACE AT THE FACILITY. B) THAT THE OPERATOR AT ALL TIMES ADHERES TO THE CODE OF CONDUCT AND MINIMUM STANDARD CONSTITUTION AS SPECIFIED BY THE OFFICE OF THE PROVINCIAL TRANSPORT REGISTRAR. C) THAT THE SERVICE AUTHORIZED BY THE OPERATING LICENCE IS PROVIDED ON A DAILY BASIS. WHERE THE VEHICLE IN INOPERATIVE FOR A PERIOD OF MORE THAN Α WEEK, THE ONUS IS ON THE OPERATOR TO INFORM THE REGULATORY ENTITY AND THE OFFICE OF THE PROVINCIAL TRANSPORT REGISTRAR OF SUCH INACTIVITY. D) THAT PASSENGERS ARE NOT PICKED UP AT ANY OTHER MINIBUS-TAXI FACILITY OTHER THAN THOSE SPECIFIED IN THE OPERATING LICENCE. E) THAT THE OPERATOR ONLY PROVIDES MINIBUS-TAXI TYPE SERVICES ON THE ROUTE(S) AUTHORIZED BY THE OPERATING LICENCE. F) THAT THE OPERATOR ONLY DISPLAYS THE LOGO OF THE ASSOCIATION HE OR SHE TS REGISTERED WITH. G) THE OPERATING LICENCE WILL BE SUMMARILY CANCELLED IN THE EVENT OF THE OPERATOR RESIGNING FROM THE ASSOCIATION WHO PROVIDED THE SUPPORT LETTER FOR THE GRANTING OF THE APPLICATION. H) IN THE EVENT OF THE OPERATOR BEING DEREGISTERED BY THE OFFICE OF THE PROVINCIAL TRANSPORT REGISTRAR, THE OPERATING LICENCE WILL BE CANCELLED IMMEDIATELY. CHARTER SERVICES:-_____ FROMPICK UP POINTS IN A RADIUS OF 50KM IN THE SALDANHA BAY MUNISIPALITY TΟ POINTS WITH IN THE R.S.A AND RETURN ON THE SAME ROUTES. THE FOLLOWING CONDITIONS WILL BE IMPOSED ON THIS CHARTER OPERATING LICENCE IN TERMS OF SECTION 57(5) OF THE NLTA: WHERE A CHARTER AUTHORITY IS ISSUED, THE HOLDER MUST ENSURE THAT A) THE PASSENGER LIST AND A COPY OF THE IDENTIFY DOCUMENT OF EACH PASSENGERS IS KEPT IN THE VEHICLE, BAR WEDDINGS, FUNERALS AND SPORTING TRIPS WHERE IT ΤS IMPOSSIBLE TO DETERMINE WHO WILL MAKE USE OF THE SERVICE . NO MUNICIPAL RANKS OR BUS TERMINALS TO BE VISITED. B) THE AUTHORITY DOES NOT ENTITLE THE OPERATOR TO RENDER ANY FORM OF C)MINIBUS TAXI-TYPE SERVICE: BUS SERVICE, SCHOLAR SERVICE AND STAFF SERVICE. D) IF THE OPERATING LICENCE SPECIFIES AN AREA FOR PICKING UP PASSENGERS SUCH A VEHICLE MAY: 1) LEAVE THE AREA OR ZONE DESCIBED IN THE OPERATING LICENCE IF, ON THE

RETURN JOURNEY, IT IS TO CARRY THE SAME PASSENGERS THAT IT CARRIES ON THE OUTWARD JOURNEY OR IF THE VEHICLE IS TO RETURN TO THAT AREA EMPTY; 2) PICK UP PASSENGERS OUTSIDE THAT AREA OR ZONE ΤF THE FARE IS PRE-BOOKED AND THE PASSENGERS WILL RETURN TO SUCH AREA. GENERIC CONDITIONS: A DUPLICATE ORIGINAL OPERATING LICENCE MARKED "FOR THE FILE" HAS A) BEEN ISSUED FOR THE SAME VEHICLE. THE SERIAL NUMBER OF THIS FACE VALUE DOCUMENT 3187538.THIS DUPLICATE DOCUMENT MUST BE KEPT IN A SAFE PLACE BY THE OPERATOR (NOT IN THE VEHICLE) AND CANNOT BE USED TO PROVIDE ANY FORM OF PUBLIC TRANSPORT SERVICE. B) WHERE THE ORIGINAL OPERATING LICENCE "MARKED FOR THE VEHICLE" IS LOST OR DAMAGED, THE HOLDER MUST IMMEDIATELY APPLY FOR A DUPLICATE OPERATING LICENCE. THE DUPLICATE ORIGINAL OPERATING LICENCE MARKED "FOR THE FILE" MAY HOWEVER BE USED BY THE OPERATOR DURING COURT CASES TO SHOW THAT THE VEHICLE IS LINKED TO A VALID OPERATING LICENCE. CWHERE THE DUPLICATE ORIGINAL OPERATING LICENCE MARKED "FOR THE FILE″ IS USED TO PROVIDE A PUBLIC TRANSPORT SERVICE WITH A VEHICLE NOT SPECIFIED THEREIN (DIFFERENT REGISTRATION, CHASSIS OR ENGINE NUMBER), THE OPERATING LICENCE WILL BE SUMMARILY WITHDRAWN USING THE PROVISIONS OF SECTION 79 OF THE NATIONAL LAND TRANSPORT ACT (ACT NO.5 OF 2009). IN SUCH CASES, THE OPERATOR WILL HAVE TO SURRENDER BOTH ORIGINAL OPERATING LICENCES AS WELL AS DISTINGUISHING MARKS RELATING TO THE SERVICE D) THE OPERATOR OR HIS OR HER AUTHORISED EMPLOYEES MAY NOT THREATEN OR INTIMIDATE ANY PERSON OR FELLOW OPERATORS. THAT THE OPERATOR AND HIS OR HER AUTHORISED EMPLOYEES ALWAYS E) MAINTAIN GOOD RELATIONS WITH THE GOVERNMENT DEPARTMENTS THE HOLDER OF THIS LICENCE IS PROHIBITED FROM ENTERING INTO ANY F) AGREEMENT WHEREBY ANOTHER PARTY IS PERMITTED TO UNDERTAKE ROAD TRANSPORTATION FOR OWN GAIN UNDER AUTHORITY OF THIS LICENCE. THE AUTHORITY IS REVIEWABLE AT ANY TIME. G) THAT THE SERVICE AUTHORIZED BY THE OPERATING LICENCE IS PROVIDED ON H) Ά DAILY BASIS. WHERE THE VEHICLE IN INOPERATIVE FOR A PERIOD OF MORE THAN Α WEEK, THE ONUS IS ON THE OPERATOR TO INFORM THE REGULATORY ENTITY AND THE OFFICE OF THE PROVINCIAL TRANSPORT REGISTRAR OF SUCH INACTIVITY. THAT THE SERVICE AUTHORIZED BY THE OPERATING LICENCE IS PROVIDED T) WITH A VEHICLE THAT IS AT ALL TIMES COMPLIANT WITH THE CONDITIONS OF THE NATIONAL ROAD TRAFFIC ACT (93 OF 1996) AND THE NATIONAL LAND TRANSPORT ACT (ACT 5 OF 2009). THAT THE SERVICE AUTHORIZED BY THE OPERATING LICENCES IS AT ALL J) TIMES PROVIDED IN A MANNER THAT IS SAFE FOR PASSENGERS AND THAT PASSENGERS ARE ΑТ ALL TIMES TREATED WITH RESPECT AND DIGNITY. THAT THE OPERATING LICENCE ONLY BE USED IN RESPECT OF THE VEHICLE K) SPECIFIED THEREIN.

L) THE OPERATOR MUST ENSURE THAT THE DRIVER OF THE VEHICLE SPECIFIED IN THE OPERATING LICENCE IS PROPERLY LICENCED AND HOLD THE REQUIRED PROFESSIONAL DRIVING PERMIT (PRDP). WHERE THE OPERATOR OR HIS OR HER AUTHORISED EMPLOYEES IS INVOLVED M) ΤN VIOLENT CONFRONTATIONS, THE OPERATING LICENCE WILL BE SUMMARILY CANCELLED USING THE PROVISIONS OF SECTION 79 OF THE NLTA. N) THE OPERATOR AND HIS OR HER AUTHORISED EMPLOYEES MAY NOT DISRUPT ANY GOVERNMENT MEETINGS. O) THE VEHICLE SPECIFIED IN THIS OPERATING LICENCE MUST EITHER BE REGISTERED IN THE NAME OF THE OPERATING LICENCE HOLDER OR THE HOLDER MUST BE REGISTERED AS THE OPERATOR OF THAT VEHICLE IN TERMS OF A VEHICLE LEASE AGREEMENT. WHERE SUCH A LEASE AGREEMENT IS TERMINATED PREMATURELY THE OPERATING LICENCE WILL BE SUSPENDED UNTIL A NEW VEHICLE IS PROCURED OR UNTIL A NEW LEASE AGREEMENT IS ENTERED INTO. OP.8246842. (2) JONKERS SIMON CLIVE SC ID NO 7207055020089. (3) DISTRICT: MALMESBURY. POSTAL ADDRESS: WIELE WAAL STRAAT 30, ROBINVALE, ATLANTIS, 7349. (4) NEW APPLICATION. (5) 1 X 22 PASSENGERS. (6) THE CONVEYANCE OF OWN EMPLOYEES. (7) AUTHORITY: STAFF SERVICE _____ 1. CONVEYANCE OF STAFF IN THE EMPLOYMENT OF SWARTLAND EXPORT DIVISION FROM ATLANTIS TO MAITLAND COL TIMBERS AND RETURN. 2. CONVEYANCE OF STAFF IN THE EMPLOYMENT OF SWARTLAND EXPORT DIVISION FROM ATLANTIS TO MOORRESSBURG AND RETURN. 3. VANAF SWARTLAND IN CHARL UYS LAAN SLUIT AAN BY OU MAMRE DARLINGWEG, REGS IN HOOFWEG DARLING OOR TREINSPOOR IN WOONGEBIED VAN DARLING, LINKS IN DURBANWEG DARLING EN TERUG OOR DIESELFDE ROETE. TIMETABLE ATLANTIS - DARLING 06H00 - 07H00 PICK UP DARLING - ATLANTIS 17H00 - 21H00 DROP OFF ATLANTIS - MOORREESBURG 06H00 - 07H00 PICK UP MOORREESBURG - ATLANTIS 17H00 - 21H00 DROP OFF ATLANTIS - MAITLAND 06H00 - 07H00 PICK UP MAITLAND - ATLANTIS 17H00 - 21H00 DROP OFF OP.8246844. (2) PHAMBA V V ID NO 8009035757080. (3) DISTRICT: WYNBERG. POSTAL ADDRESS: B1097, SITE B, KHAYELITSHA, 7784. (4) ADDITIONAL AUTHORITY, PERMIT NO. 1780748/3 FROM PHAMBA V V (14 X PASSENGERS, DISTRICT: WYNBERG). (5) 1 X 14 PASSENGERS. (6) THE CONVEYANCE OF TAXI PASSENGERS. (7) AUTHORITY: Permit No. 1780748/3 J15 SAMORA MACHEL - CLAREMONT _____ FROM SAMORA MACHEL INTO OLIVER TAMBO DRIVE, RIGHT INTO VANGUARD DRIVE, LEFT INTO LANSDOWNE ROAD, RIGHT INTO JAN SMUTS DRIVE, LEFT INTO TURFHALL ROAD, RIGHT INTO PRINCE ARTHUR ROAD, LEFT INTO LANSDOWNE ROAD, RIGHT INTO FIR STREET TO TAXI RANK IN CLAREMONT AND RETURN. J16 SAMORA MACHEL - CLAREMONT VIA WYNBERG _____ FROM SAMORA MACHEL INTO OLIVER TTAMBO DRIVE, RIGHT INTO VANGUARD DRIVE,

LEFT INTO LANSDOWNE ROAD, AROUND WETTON CIRCLE INTO WETTON ROAD, LEFT TNTO MOROM ROAD, LEFT INTO THOMAS ROAD TO THE WYNBERG TAXI RANK DROP-OFF ONLY, INTO CHURCH STREET, RIGHT INTO EGHAM STREET, LEFT INTO WETTON ROAD, RIGHT INTO MAIN ROAD, RIGHT INTO RALPH STREET, LEFT INTO FIR STREET TO CLAREMONT TAXI RANK AND RETURN. ADDITIONAL AUTHORITY _____ F51 NYANGA - WYNBERG VIA CLAREMONT FROM TAXI RANK AT NYANGA, ALONG EMMS DRIVE, RIGHT INTO LANSDOWNE ROAD, RIGHT INTO JAN SMUTS DRIVE, LEFT INTO TURFHALL ROAD, RIGHT INTO PRINCE ARTHUR ROAD, LEFT INTO LANSDOWNE ROAD WHICH BECOMES STANHOPE ROAD, RIGHT INTO STATION ROAD TO TAXI RANK AT CLAREMONT RAILWAY STATION, FROM TAXI RANK IN CLAREMONT, INTO NEWRY ROAD, LEFT INTO MAIN ROAD, ALONG MAIN ROAD, LEFT INTO WETTON ROAD WYNBERG, ALONG WETTON ROAD, INTO OLD WETTON ROAD, RIGHT INTO THOMAS ROAD TO TAXI RANK IN MOROM ROAD WYNBERG SUBJECT TO THE CONDITION THAT NO PASSENGERS ARE PICKED-UP IN MAIN ROAD BETWEEN CLAREMONT AND WYNBERG AND FURTHER THAT PASSENGERS ARE ONLY DROPPED-OFF IN CLAREMONT AND NOT PICKED-UP. 12 NYANGA - WYNBERG _____ FROM TAXI RANK AT NYANGA, ALONG EMMS DRIVE, RIGHT INTO LANSDOWNE ROAD TO WETTON CIRCLE, ALONG WETTON ROAD, LEFT INTO MORON ROAD TO TAXI RANK AT WYNBERG AND RETURN AS FOLLOWS: RIGHT INTO CHURCH STREET, RIGHT INTO EGHAM STREET, RIGHT INTO WETTON ROAD, ALONG WETTON ROAD TO WETTON CIRCLE, INTO LANSDOWNE ROAD, INTO EMMS DRIVE TO NYANGA TAXI RANK NYANGA. 13 NYANGA - CLAREMONT ------FROM TAXI RANK AT NYANGA, ALONG EMMS DRIVE, RIGHT INTO LANSDOWNE ROAD, RIGHT INTO JAN SMUTS DRIVE, LEFT INTO TURFHALL ROAD, RIGHT INTO PRINCE ARTHUR ROAD, LEFT INTO LANSDOWNE ROAD WHICH BECOMES STANHOPE ROAD, RIGHT INTO STATION ROAD TO TAXI RANK AT CLAREMONT RAILWAY STATION AND RETURN ALONG THE SAME ROUTE. 5 GUGULETU - CLAREMONT _____ FROM TAXI RANK AT NY 1 AND KLIPFONTEIN ROAD GUGULETU, RIGHT INTO NY 1, LEFT INTO NY 75, RIGHT INTO NY 72, RIGHT INTO LANSDOWNE ROAD, RIGHT INTO JAN SMUTS DRIVE, LEFT INTO TURFHALL ROAD, RIGHT INTO PRINCE ARTHUR ROAD, LEFT INTO LANSDOWNE ROAD, ALONG LANSDOWNE ROAD WHICH BECOMES STANHOPE ROAD, RIGHT INTO STATION ROAD TO TAXI RANK AT RAILWAY STATION CLAREMONT AND RETURN ALONG THE SAME ROUTE. 160 CROSS ROADS - WYNBERG _____ FROM TAXI TERMINUS AT CROSS ROADS INTO STOCK ROAD, INTO LANSDOWNE ROAD TO WETTON CIRCLE, INTO WETTON ROAD, LEFT INTO MOROM ROAD TO TAXI FACILITY AT WYNBERG AND RETURN AS FOLLOWS: INTO CHURCH ROAD, INTO EGHAM ROAD, RIGHT INTO WETTON ROAD, REST OF ROUTE IS THEN THE SAME AS THE FORWARD JOURNEY. 429 CROSS ROADS - CLAREMONT _____ FROM TAXI RANK IN CROSS ROADS, INTO LANSDOWNE ROAD, RIGHT INTO JAN SMUTS DRIVE, LEFT INTO TURFHALL ROAD, RIGHT INTO PRINCE ARTHUR STREET, LEFT INTO LANSDOWNE ROAD, ALONG LANSDOWNE ROAD, LEFT INTO STANHOPE ROAD, RIGHT INTO STATION ROAD TO TAXI RANK IN STATION ROAD CLAREMONT AND RETURN ALONG THE

SAME ROUTE. I60 NYANGA - GUGULETU ------FROM NYANGA INTO EMMS DRIVE, LEFT INTO TERMINUS ROAD, RIGHT INTO NY78, LEFT INTO NY5, RIGHT INTO NY6, LEFT INTO NY108, LEFT INTO NY1, LEFT INTO NY3 WHICH BECOMES TERMINUS ROAD, RIGHT INTO TERMINUS ROAD TO NYANGA TAXI RANK. 161 NYANGA - PHILIPPI - LOWER CROSS ROADS _____ FROM NYANGA TAXI RANK, LEFT INTO EMMS DRIVE, WHICH BECOMES NQWEBEBE ROAD, RIGHT INTO INGULUBE ROAD, RIGHT INTO SHELVIT ROAD, LEFT INTO GUNFLOWER ROAD TO THE TEMPORAL TAXI RANK NEXT TO THE POLICE STATION AND RETURN. I62 GUGULETU - NYANGA _____ FROM EYONA TAXI RANK, INTO NY1 LEFT INTO NY3, RIGHT INTO EMMS DRIVE TO THE NYANGA TAXI RANK AND RETURN. 163 GUGULETU - PHILIPPI - LOWER CROSS ROADS FROM GUGULETU EYONA TAXI RANK, LEFT INTO NY1, LEFT INTO LANSDOWNE ROAD, RIGHT INTO MOWOOD ROAD, RIGHT INTO RUTH FIRST ROAD, RIGHT INTO NQWEBEBA, RIGHT INTO INGULUBE ROAD RIGHT INTO SHELVIT ROAD, LEFT INTO GUNFLOWER ROAD. TO THE TEMPORAL RANK NEXT TO THE POLICE STATION AND RETURN. 175 NYANGA - WYNBERG VIA LOWER CROSS ROAD VIA PHILIPPI _____ FROM NYANGA TAXI RANK, LEFT INTO EMMS DRIVE, LEFT INTO LANSDOWNE ROAD, RIGHT INTO STOCK ROAD, RIGHT INTO GUNFLOWER ROAD, LEFT INTO SHELVIT ROAD, LEFT INTO INGULUBE ROAD, RIGHT INTO NGWEBEBA ROAD, LEFT INTO RUTH FIRST, RIGHT INTO MOWOOD ROAD, LEFT INTO LANSDOWNE ROAD AROUND WETTON CIRCLE, INTO THOMAS ROAD TO THE WYNBERG TAXI RANK AND RETURN. 176 NYANGA - CLAREMONT VIA GUGULETU -----FROM NYANGA TAXI RANK INTO EMMS DRIVE, LEFT INTO NY73, RIGHT INTO NY1, INTO EYONA TAXI RANK, INTO NY1, INTO KLIPFONTEIN ROAD IN GUGULETU, RIGHT INTO NY75, RIGHT INTO NY72, RIGHT INTO LANSDOWNE ROAD, RIGHT INTO JAN SMUTS DRIVE, LEFT INTO TURFHALL ROAD, RIGHT INTO PRINCE ARTHUR ROAD, LEFT INTO LANSDOWNE ROAD, ALONG LANSDOWNE ROAD WHICH BECOMES STANHOPE ROAD, RIGHT INTO STATION ROAD TO TAXI RANK AT RAILWAY STATION CLAREMONT AND RETURN ALONG THE SAME ROUTE. 177 NYANGA - CLAREMONT VIA GUGULETU _____ FROM NYANGA TAXI RANK, RIGHT INTO EMMS DRIVE, LEFT INTO TERMINUS ROAD, RIGHT INTO NY78, LEFT INTO NY5, RIGHT INTO NY6, LEFT INTO NY108 BECOMES KLIPFONTEIN ROAD, INTO TAXI RANK INTO KLIPFONTEIN ROAD, LEFT INTO DUINEFONTEIN ROAD, RIGHT INTO TURFHALL ROAD, RIGHT INTO PRINCE ARTHUR ROAD, LEFT INTO LANSDOWNE ROAD, ALONG LANSDOWNE ROAD WHICH BECOMES STANHOPE STREET, RIGHT INTO STATION ROAD, CLAREMONT AT RAILWAY STATION, CLAREMONT AND RETURN ALONG SAME ROUTE. 178 NYANGA - CLAREMONT VIA PHILLIPPI _____ FROM TAXI RANK IN NYANGA, LEFT INTO EMMS DRIVE, WHICH BECOMES INGULUBE ROAD, INTO PHILLIPPI TAXI RANK INTO INGULUBE ROAD, LEFT INTO LANSDOWNE

INTO

ROAD, RIGHT INTO JAN SMUTS DRIVE, LEFT INTO TURFHALL ROAD, RIGHT INTO PRINCE ARTHUR ROAD, LEFT INTO LANSDOWNE ROAD, INTO STANHOPE ROAD, RIGHT INTO STATION ROAD, TO TAXI RANK AT CLAREMONT RIALWAY STATION CLAREMONT AND RETURN ALONG THE SAME ROUTE. 179 NYANGA - CLAREMONT VIA CROSS ROAD _____ FROM NYANGA TAXI RANK, LEFT INTO EMMS DRIVE, RIGHT INTO SITHANDATHU ROAD, INTO CROSS ROADS INFORMAL TAXI RANK INTO STOCK ROAD, RIGHT INTO LANSDOWNE ROAD, RIGHT INTO JAN SMUTS DRIVE, LEFT INTO TURFHALL ROAD, RIGHT INTO PRINCE ARTHUR STREET, LEFT INTO LANSDOWNE ROAD, ALONG LANSDOWNE ROAD, LEFT INTO STANHOPE ROAD, RIGHT INTO STATION ROAD TO TAXI RANK IN STATION ROAD, CLAREMONT AND RETURN ALONG THE SAME ROUTE. 180 NYANGA - WYNBERG VIA GUGULETU -----FROM NYANGA TAXI RANK RIGHT INTO EMMS DRIVE, LEFT INTO TERMINUS ROAD, INTO NY3, RIGHT INTO NY1, RIGHT INTO EYONA RANK, LEFT INTO NY1, INTO LANSDOWNE ROAD, AROUND WETTON CIRCLE, ALONG WETTON ROAD, OVER ROSMEAD AVE, LEFT TNTO MOROM ROAD TO TAXI RANK IN WYNBERG AND RETURN AS FOLLOWS: INTO CHURCH STREET, RIGHT INTO EGHAM STREET, RIGHT INTO WETTON ROAD, REST OF ROUTE IS THEN THE SAME AS THE FORWARD JOURNEY. 181 NYANGA - WYNBERG VIA PHILLIPPI _____ FROM NYANGA TAXI RANK, LEFT INTO EMMS DRIVE WHICH BECOMES INGULUBE ROAD, INTO PHILLIPPI TAXI RANK INTO INGULUBE ROAD, LEFT INTO LANSDOWNE ROAD, AROUND WETTON CIRCLE INTO WETTON ROAD, ALONG WETTON ROAD OVER ROSMEAD AVENUE, LEFT INTO MOROM ROAD, INTO TAXI RANK IN WYNBERG AND RETURN AS FOLLOWS: INTO CHURCH STREET, INTO EGHAM STREET, RIGHT INTO WETTON ROAD, REST OF ROUTE IS THE SAME AS THE FORWARD JOURNEY. 182 NYANGA - WYNBERG VIA CROSS ROADS _____ FROM NYANGA TAXI RANK, LEFT INTO EMMS DRIVE, RIGHT INTO SITHANDATHU ROAD, LEFT INTO CROSS ROAD INFORMAL TAXI RANK, INTO STOCK ROAD, RIGHT INTO LANSDOWNE ROAD, TO WETTON CIRCLE, INTO WETTON ROAD, LEFT INTO MOROM ROAD ΤO TAXI RANK AT WYNBERG AND RETURN AS FOLLOWS: INTO CHURCH STREET INTO EGHAM STREET, RIGHT INTO WETTON ROAD, REST OF ROUTE IS THEN THE SAME AS THE FORWARD JOURNEY. 196 NYANGA - GAUTENG _____ FROM NYANGA TAXI RANK, TURN RIGHT INTO EMM'S DRIVE, TURN RIGHT INTO TERMINUS ROAD, TURN LEFT INTO NTLANGANISO ROAD PROCEED STRAIGHT INTO M22, TURN RIGHT INTO R300, TURN RIGHT INTO N1 PAARL, INTO HUGUENOT TUNNEL INTO WORCESTER, INTO TOUWS RIVER, INTO N1 LAINGSBURG, INTO N1 BEAUFORT WEST, INTO N1 THREE SISTERS, TURN LEFT INTO N12 VICTORIA WEST, INTO N12 BRITS TOWN, INTO N12 HOPE TOWN, INTO N12 KIMBERLEY, INTO N12 WARRENTON, INTO CARLTONVILLE, TURN RIGHT INTO M1 PROCEED STRAIGHT INTO SMITH STREET, TURN RIGHT INTO WANDERES STREET TO TAXI RANK IN GAUTENG AND RETURN. 197 NYANGA - GAUTENG _____ FROM NYANGA TAXI RANK, TURN RIGHT INTO EMM'S DRIVE, TURN RIGHT INTO TERMINUS ROAD, TURN LEFT INTO NTLANGANISO ROAD, PROCEED STRAIGHT INTO M22, TURN RIGHT INTO R300, TURN RIGHT INTO N1 PAARL, INTO HUGUENOT TUNNEL,

WORCESTER INTO TOUWS RIVER INTO N1 LAINGSBURG, INTO N1 BEAUFORT WEST, TNTO N1 THEE SISTERS, INTO N1 RICHMOND, INTO HANOVER INTO COLESBURG, TURN LEFT INTO N1 INTO BLOEMFONTEIN, TURN RIGHT INTO CHURCH STREET, PROCEED STRAIGHT INTO TAXI RANK IN BLOEMFONTEIN DROP-OFF BACK INTO CHURCH STREET, TURN RIGHT INTO N1 INTO N5 INTO WINBURG, TURN LEFT INTO N1 INTO VENTERSBURG, INTO KROONSTAD N1, INTO THE TOLLGATE INTO SMITH STREET AND RETURN RIGHT INTO WANDERES STREET TO TAXI RANK IN GAUTENG AND RETURN. K33 JOBURG (CROSS ROADS) - WYNBERG ------FROM JOBURG TAXI RANK INTO LANSDOWNE ROAD AROUND WETTON CIRCLE INTO WETTON ROAD, LEFT INTO MOROM ROAD, LEFT INTO THOMAS ROAD TO THE WYNBERG TAXI RANK AND RETURN. J7 JOE-BURG CROSS ROAD) - CLAREMONT _____ FROM JOE-BURG TAXI RANK LANSDOWNE ROAD, PROCEED DOWN LANSDOWNE ROAD, TURN RIGHT INTO JAN SMUTS DRIVE, THEN LEFT INTO TURFHALL ROAD, THEN RIGHT INTO PRINCE ARTHUR ROAD, THEN LEFT INTO LANSDOWNE ROAD, THEN RIGHT INTO FIR ROAD TO THE CLAREMONT TAXI RANK AND RETURN. H10 NYANGA - LADY FRERE _____ FROM TAXI RANK AT NYANGA, RIGHT INTO EMMS DRIVE, RIGHT INTO SITHANDATHU STREET, LEFT INTO NTLANGANO STREET, INTO BORCHARDS QUARRY ROAD, LEFT ONTO N2 ONTO R300 ONTO N1, ALONG N1 TO BEAUFORT WEST, IN DONKIN STREET, RIGHT INTO VOORTREKKER STREET, INTO R61, ALONG R61 TO ABERDEEN, LEFT ONTO R57 TO GRAAFF- REINET, INTO KOLLEGE STREET TO CHURCH STREET GRAAFF- REINET, RIGHT TO CALEDON STREET, ALONG R57 THEN ALONG THE R61 TO CRADOCK, INTO MORTIMER STREET, CRADOCK, ALONG R32 TO COOKHOUSE BACK ALONG R32 TO CRADOCK, THEN ALONG R61 TO QUEENSTOWN, RIGHT INTO ROBERTSON ROAD, RIGHT INTO CALDERWOOD STREET TO TAXI RANK IN CALDERWOOD STREET, QUEENSTOWN RIGHT INTO CATHCART ROAD, ALONG R61 TO TAXI RANK IN LADY FRERE AND RETURN ALONG THE SAME ROUTE. A53 NYANGA - UMTATA _____ FROM THE TAXI RANK IN NYANGA, INTO SITHANDDATU DRIVE, LEFT INTO ZWELITSHA DRIVE, LEFT INTO MILLER ROAD, RIGHT INTO OWEN ROAD, RIGHT INTO KLIPFONTEIN ROAD, LEFT INTO QUARRY ROAD, RIGHT INTO SETTLERS WAY (N2), LEFT ONTO R300, RIGHT ONTO N1, ALONG N1 TO BEAUFORT WEST, RIGHT ONTO R61, ALONG R61 TO ABERDEEN, LEFT ONTO R57 TO GRAAF-REINET, RIGHT ONTO R61 TO TAXI RANK IN UMTATA AND RETURN ALONG THE SAME ROUTE. A54 NYANGA - TELLE BRIDGE _____ FROM THE TAXI RANK IN NYANGA, INTO SITHANDDATU DRIVE, LEFT INTO ZWELITSHA DRIVE, LEFT INTO MILLER ROAD, RIGHT INTO OWEN ROAD, RIGHT INTO KLIPFONTEIN ROAD, LEFT INTO QUARRY ROAD, RIGHT INTO SETTLERS WAY (N2), LEFT ONTO R300,

RIGHT ONTO N1, ALONG N1 TO COLESBERG, RIGHT ONTO R58 TO LADY GREY, RIGHT

LEFT

ONTO R393 TO STERKSPRUIT ONTO PALMIET AT TELLE BRIDGE AND RETURN ALONG THE SAME ROUTE. A55 NYANGA - KING WILLIAMSTOWN ------FROM THE TAXI RANK IN NYANGA, INTO SITHANDDATU DRIVE, LEFT INTO ZWELITSHA DRIVE, LEFT INTO MILLER ROAD, RIGHT INTO OWEN ROAD, RIGHT INTO KLIPFONTEIN ROAD, LEFT INTO QUARRY ROAD, RIGHT INTO SETTLERS WAY (N2), LEFT ONTO R300. RIGHT ONTO N1, ALONG N1 TO BEAUFORT WEST, RIGHT ONTO R61, ALONG R61 TO ABERDEEN, LEFT ONTO R57 TO GRAAF-REINET, RIGHT ONTO R63 TO KEISKAMMAHOEK, PROCEED ALONG R352 TO TANDALA, LEFT ONTO N2 TO KING WILLIAMS TOWN, RIGHT INTO WELLINGTON STREET TO TAXI RANK IN KING WILLIAMS TOWN AND RETURN ALONG THE SAME ROUTE. A56 NYANGA - EAST LONDON _____ FROM THE TAXI RANK IN NYANGA, INTO SITHANDDATU DRIVE, LEFT INTO ZWELITSHA DRIVE, LEFT INTO MILLER ROAD, RIGHT INTO OWEN ROAD, RIGHT INTO KLIPFONTEIN ROAD, LEFT INTO QUARRY ROAD, RIGHT INTO SETTLERS WAY (N2), ALONG N2 TO EAST LONDON AND RETURN ALONG THE SAME ROUTE. L35 LOWER CROSSROADS - WYNBERG _____ FROM THE TAXI RANK IN OWANGI STREET, TURN RIGHT INTO STOCK ROAD, TURN LEFT INTO LANSDOWNE ROAD TO WETTON CIRCLE ALONG WETTON ROAD, TURN LEFT INTO MORON ROAD TO TAXI RANK AT WYNBERG AND RETURN AS FOLLOWS: RIGHT INTO CHURCH STREET INTO EGHAM STREET, INTO WETTON ROAD ALONG WETTON ROAD TO WETTON CIRCLE INTO LANSDOWNE ROAD, TURN RIGHT INTO EISLEBEN ROAD, TURN LEFT INTO SYMPHONY WAY, TURN RIGHT INTO SPORT ROAD, TURN LEFT INTO NONDLWANA ROAD, TURN RIGHT INTO THEKWANE ROAD, TURN LEFT INTO LANSDOWNE ROAD LEFT TO INDWE STREET, TURN LEFT INTO MYEZO DRIVE, TURN RIGHT INTO LUZUKO DRIVE, INTO NGQWANGI ROAD TO LOWER CROSS ROADS TAXI RANK. L36 PHILIPPI - WYNBERG FROM PHILLIPI STATION, INTO NGULUBE ROAD, LEFT INTOLLANSDOWNE ROAD TO WETTON CIRCLE ALONG WETTON ROAD, LEFT INTO MORON ROAD TO TAXI RANK AT WYNBERG AND RETURN AS FOLLOWS: RIGHT INTO CHURCH STREET, RIGHT INTO EGHAM, RIGHT INTO WETTON ROAD, ALONG WETTON ROAD TO WETTON CIRCLE INTO LANSDOWNE ROAD, RIGHT INTO MONWOOD ROAD, TURN RIGHT TO RUTH FIRST ROAD, TURN RIGHT ТΟ NQWEBEBA STREET, LEFT TO NGULUBE ROAD, TURN LEFT TO NGQWANGI ROAD, TURN LEFT TO NTLOYIYA ROAD, TURN LEFT INTO SYMPHONY WAY, TURN LEFT INTO NGULUBE ROAD TO PHILLIPI TAXI RANK. L41 SAMORA MACHEL - WYNBERG _____ FROM SAMORA MACHEL INFORMAL TAXI RANK INTO OLIVER TAMBO DRIVE RIGHT INTO VANGUARD DRIVE LEFT INTO LANSDOWNE ROAD AROUND THE CIRCLE INTO WETTON

INTO MAROM ROAD LEFT INTO THOMAS ROAD TO THE WYNBERG TAXI RANK AND RETURN. OP.8246851. (2) ROLAND WENTZEL R ID NO 6111045104089. (3) DISTRICT: GANYESA. POSTAL ADDRESS: 7 SACKVILLE CLOSE, BELHAR, BELHAR, 7493. (4) NEW APPLICATION. (5) 1 X 10 PASSENGERS. (6) THE CONVEYANCE OF TAXI PASSENGERS. (7) AUTHORITY: SCHOLAR TRANSPORT _____ FROM PLACE OF BUSINESS 7 SACKVILLE CLOSE BELHAR. PICK UP IN ELSIES, LEONSDALE, MATROOSFONTEIN AND SALBROUN AND DROP OFF AT SAINT AUGUSTINE SCHOOL AND ACCORDINE SCHOOL. OP.8246852. (2) GABA VELILE V ID NO 4910175493085. (3) DISTRICT: WYNBERG. POSTAL ADDRESS: F 16 XABISO SQUARE, KHAYELITSHA, 7784. (4) NEW APPLICATION. (5) 1 X 15 PASSENGERS. (6) THE CONVEYANCE OF TAXI PASSENGERS. (7) AUTHORITY: 132 KHAYELITSHA - BELLVILLE FROM TAXI RANK AT KHAYELITSHA, LEFT AT TRAFFIC SIGNAL, LEFT ONTO N2, PROCEED ALONG N2, LEFT AT R300 OFF-RAMP, ALONG R300 TOWARDS BELLVILLE, LEFT AT KUILSRIVER / BELLVILLE OFF-RAMP, LEFT INTO STRAND STREET, WHICH BECOMES VOORTREKKER ROAD BELLVILLE, LEFT INTO MODDERDAM ROAD, RIGHT INTO BELRAIL ROAD TO BELLVILLE TAXI RANK BELLVILLE AND RETURN ALONG THE SAME ROUTE. OP.8246853. (2) GABA VELILE V ID NO 4910175493085. (3) DISTRICT: WYNBERG. POSTAL ADDRESS: F 16 XABISO SQUARE, KHAYELITSHA, 7784. (4) NEW APPLICATION. (5) 1 X 15 PASSENGERS. (6) THE CONVEYANCE OF TAXI PASSENGERS. (7) AUTHORITY: 132 KHAYELITSHA - BELLVILLE _____ FROM TAXI RANK AT KHAYELITSHA, LEFT AT TRAFFIC SIGNAL, LEFT ONTO N2, PROCEED ALONG N2, LEFT AT R300 OFF-RAMP, ALONG R300 TOWARDS BELLVILLE, LEFT AT KUILSRIVER / BELLVILLE OFF-RAMP, LEFT INTO STRAND STREET, WHICH BECOMES VOORTREKKER ROAD BELLVILLE, LEFT INTO MODDERDAM ROAD, RIGHT INTO BELRAIL ROAD TO BELLVILLE TAXI RANK BELLVILLE AND RETURN ALONG THE SAME ROUTE. OP.8246857. (2) HINDLEY WAYNE CHRISTO WC ID NO 7108185313081. (3) DISTRICT: STRAND. POSTAL ADDRESS: 7 JEFTHA STREET, RUSTHOF, STRAND, 7140. (4) NEW APPLICATION. (5) 1 X 10 PASSENGERS. (6) THE CONVEYANCE OF OTHER. (7) AUTHORITY: CHARTER SERVICE -----FROM PICK UP POINTS SITUATED WITHIN A RADIUS OF 20 KILOMETERS FROM PLACE OF BUSINESS SITUATED AT 7 JEFTHA STREET, RUSTHOF, STRAND TO POINTS WITHIN THE REPUBLIC OF SOUTH AFRICA AND RETURN. SCHOLAR SERVICE _____ TRANSPORT OF LEARNERS FROM THEIR PLACE OF RESIDENCE SITAUTED AT SOMERSET WEST TO SOMERSET WEST METHODIST PRIMARY IN SOMERSET WEST AND RETURN ALONG THE SAME ROUTE. TIMETABLE

MORNING 06H30 - 07H20 AM AFTERNOON 14H15 - 15H15 PM OP.8246858. (2) KING G.P. ID NO 8009085145087. (3) DISTRICT: PAARL. POSTAL ADDRESS: 27 DE OUDE PARK FLATS, SKOOLSTREET, PAARL, 7646. (4) NEW APPLICATION. (5) 1 X 22 PASSENGERS. (6) THE CONVEYANCE OF OTHER. (7) AUTHORITY: CHARTER SERVICE _____ FROM PICK UP POINTS WITHIN A RADIUS OF 30 KM FROM PLACE OF BUSINESS SITUATED AT 27 DEUDE STREET, PAARL FLATS, SKOOL STREET, PAARL TO POINTS WITHIN THE REPUBLIC OF SOUTH AFRICA AND RETURN. OP.8246861. (2) KAZIE ZUBAIR ACHMAT ZA ID NO 7801305221081. (3) DISTRICT: SOMERSET WEST. POSTAL ADDRESS: 10 ZYDENBOS AVE, BRIDGEWATER, SOMERSET WEST, 7130. (4) NEW APPLICATION. (5) 1 X 15 PASSENGERS. (6) THE CONVEYANCE OF OTHER. (7) AUTHORITY: CHARTER SERVICE _____ FROM PICK UP POINTS WITHIN A RADIUS OF 35 KM FROM PLACE OF BUSINESS SITUATED AT NO 10 ZYDENBOS AVENUE, BRIDGEWATER, SOMERSET WEST TO POINTS WITHIN THE REPUBLIC OF SOUTH AFRICA AND RETURN. OP.8246871. (2) KHWINANA MZOVUYO M ID NO 7201185759088. (3) DISTRICT: CALEDON. POSTAL ADDRESS: P.O. BOX 460, KLEINMOND, 7195. (4) NEW APPLICATION. (5) 1 X 15 PASSENGERS. (6) THE CONVEYANCE OF OTHER. (7) AUTHORITY: CHARTER SERVICE _____ FROM PICK UP POINTS WITHIN A RADIUS OF 45 KM FROM PLACE OF BUSINESS SITUATED AT 8366 KUYASA STREET, KLEINMOND TO POINTS WITHIN THE REPUBLIC OF SOUTH AFRICA AND RETURN. OP.8246885. (2) OLIPHANT KIEWIET PETRUS KP ID NO 5612145016082. (3) DISTRICT: WORCESTER. POSTAL ADDRESS: LELIESINGEL 912, TOUWSRIVIER, 6880. (4) NEW APPLICATION. (5) 1 X 66 PASSENGERS. (6) THE CONVEYANCE OF OTHER. (7) AUTHORITY: CHARTER SERVICE _____ FROM PICK UP WITHIN A RADIUS OF 80KM IN THE BREEDEVALLEY MUNICIPALITY AREA FROM PLACE OF BUSINESS SITUATED AT 912 LELIESINGEL STR TOUWSRIVIER, 6880 TO POINTS WITHIN THE RSA AND RETURN. OP.8246888. (2) BILITANE NOMOKOZA BOLOBOLO NB ID NO 5206145737084. (3) DISTRICT: WYNBERG. POSTAL ADDRESS: G2889, NYANGA, NYANGA, 7750. (4) NEW APPLICATION. (5) 1 X 16 PASSENGERS. (6) THE CONVEYANCE OF TAXI PASSENGERS. (7) AUTHORITY: E43 SAMORA MACHEL - CAPE TOWN _____ FROM SAMORA MACHEL, INTO CHRIS HANI CRESCENT, RIGHT INTO OLIVER THAMBO DRIVE, RIGHT INTO VANGUARD DRIVE, LEFT ONTO N2, ALONG N2 WHICH BECOMES SETTLERS WAY, WHICH BECOMES EASTERN BOULEVARD, LEFT INTO OSWALD PIROW STREET, RIGHT ONTO TOP DECK CAPE TOWN RAILWAY STATION CAPE TOWN AND RETURN ALONG THE SAME ROUTE SUBJECT TO THE CONDITION THAT ON THE FORWARD JOURNEY

NO PASSENGERS ARE PICKED -UP AFTER LEAVING SAMORA MACHEL AND ON THE RETURN JOURNEY NO PASSENGERS ARE DROPPED -OFF BEFORE REACHING SAMORA MACHEL. G54 SAMORA MACHEL - SEA POINT _____ FROM TAXI RANK AT SAMORA MACHEL INTO OLIVER TAMBO CRESCENT, RIGHT INTO VANGUARD DRIVE, LEFT INTO WELTEVREDEN, RIGHT INTO DUINEFONTEIN ROAD, LEFT INTO KLIPFONTEIN WHICH BECOMES DURBAN ROAD, INTO ST.PERES ROAD, RIGHT INTO MAIN ROAD MOWBRAY PROCEED ALONG MAIN ROAD WHICH BECOMES VICTORIA ROAD, STR LOWRY ROAD, RIGHT INTO OSWALD PIROW STREET, LEFT INTO STATION DECK (DROP-OFF), LEFT INTO OSWALD PIROW, LEFT INTO HERTZOG BOULEVARD, LEFT INTO HEERENGRACHT, RIGHT INTO HANS STRIJDOM, LEFT INTO BUITENGRACHT STREET, RIGHT INTO SOMERSET ROAD, PROCEED ALONG SOMERSET ROAD WHICH BECOMES MAIN ROAD TO REGENT ROAD, SEA POINT (DROP-OFF) RETURN ALONG REGENT ROAD, MAIN ROAD WHICH BECOMES SOMERSET ROAD, LEFT INTO BUITENGRACHT, RIGHT INTO HANS STRIJDOM, LEFT INTO HEERENGRACHT, RIGHT INTO HERTZOG BOULEVARD, RIGHT INTO OSWALD PIROW, RIGHT INTO STATION DECK AND RETURN LEFT INTO OSWALD PIROW, RIGHT INTO EASTERN BOULEVARD WHICH BECOMES SETTLERS WAY, TAKE OFF RAMP TO DUINEFONTEIN ROAD, PROCEED ALONG DUINEFONTEIN ROAD WHICH BECOMES VANGUARD EXPRESSWAY, LEFT INTO OLIVER TAMBO DRIVE TO SAMORA MACHEL TAXI RANK SUBJECT TO THE CONDITION THAT NO PASSENGERS BE PICKED UP AFTER LEAVING SAMORA MACHELL AND PASSENGERS MAYONLY BE PICKED UP ON STATION DECK (RAILWAY STATION) ON RETURN JOURNEY. 125 SAMORA MACHEL - MELKBOSSTRAND - KILLARNEY _____ FROM SAMORA MACHEL TAXI RANK INITO CHRIS HANI CRESCENT, RIGHT INTO OLIVER DRIVE, RIGHT INTO VANGUARD DRIVE, LEFT ONTO N2, RIGHT INTO VANGUARD DRIVE. LEFT AT OFF-RAMP TO BOSMANSDAM ROAD, PROCEED ALONG BOSMANSDAM ROAD, RIGHT INTO MONTAGU DRIVE, RIGHT AT KOEBERG ROAD, LEFT INTO BLAAUWBERG ROAD, RIGHT INTO MARINE DRIVE TO BLUE PETER HOTEL, PROCEED ALONG OTTO DU PLESSIS DRIVE TO MELKBOSSTRAND AND PROCEED OVER THE R27, WEST COAST ROAD TO N7, RIGHT INTO N7 ALONG N7 TO POTSDAM ROAD, RIGHT INTO POTSDAM ROAD ALONG POTSDAM ROAD TO TAXI RANK AT KILLARNEY AND RETURN ALONG THE SAME ROUTE SUBJECT TO THE CONDITION ONCE THE VEHICLE LEAVES SAMORA MACHEL NO PASSENGERS ARE PICKED UP AND ON RETURN JOURNEY NO PASSENGERS SET DOWN BEFORE SAMORA MACHEL IS REACHED. OP.8246891. (2) KEWANA THULISWA HELDA TH ID NO 8512290456082. (3) DISTRICT: WYNBERG. POSTAL ADDRESS: 8513 QWANGI DRIVE, PHILLIPI, 7750. (4) NEW APPLICATION. (5) 1 X 14 PASSENGERS. (6) THE CONVEYANCE OF OTHER. (7) AUTHORITY: CHARTER SERVICE _____ FROM PICK UP POINTS WITHIN A RADIUS OF 40 KM FROM PLACE OF BUSINESS SITUATED AT 4051 BARCELONA STREET, LOWER CROSS ROADS TO POINTS WITHIN THE RSA AND RETURN.

OP.8246892. (2) ABRAHAMS ANDRIES A ID NO 6410025236089. (3) DISTRICT: CAPE TOWN. POSTAL ADDRESS: 48 WILGER STREET, WITTEKLIP, LOUWVILLE, 7380. (4) NEW APPLICATION. (5) 1 X 15 PASSENGERS. (6) THE CONVEYANCE OF OTHER. (7) AUTHORITY: CHARTER SERVICE _____ FROM PICK UP POINTS SITUATED WITHIN A RADIUS OF 35 KM FROM PLACE OF BUSINESS SITUATED AT NO 48 WILGER STREET, WITTEKLIP, LOUWVILLE TO POINTS WITHIN THE RSA AND RETURN. OP.8246900. (2) BENELWA MADODA MICHAEL M ID NO 6203036435083. (3) DISTRICT: CAPE TOWN. POSTAL ADDRESS: 31620 DU NOON, SIYABONGA STREET, MILNERTON, 7441. (4) NEW APPLICATION. (5) 1 X 13 PASSENGERS. (6) THE CONVEYANCE OF TAXI PASSENGERS. (7) AUTHORITY: 081.CAPE TOWN STATION DECK - DURBAN - LADYBRAND _____ FROM CAPE TOWN STATION DECK, LEFT INTO OSWALD PIROW ROAD, THEN RIGHT INTO N1, TO WORCESTER, TO LAINGSBURG, TO BEAUFORT WEST, TO THREE SISTERS, TO RICHMOND, TO HANOVER, TO SPRINGFONTEIN, TO BLOEMFONTEIN, TURN RIGHT TO N8, TO BOTSHABELO, TO THABA NCHU, TO R26, TO CLOCOLAN, TO FICKSBURG, TO FORIESBURG, TO R711, TO CLARENS, TO R712, TO PHUTHADITJHABA, TURN RIGHT ΤO R74, TO BERGVILLE, TO R103, TO FRERE, TO ESCORT, TO MOOI RIVIER, TO ROSETTA, TO HOWICK, TO PIETERMARITZBURG, N3, LEFT INTO OLD DUTCH ROAD WHICH BECOMES ALICE STREET INTO ALBERT STREET TURN LEFT INTO UMGENI ROAD ΤO DURBAN TAXI RANK AND RETURN. 082.CAPE TOWN - DURBAN - WINBURG FROM TOP DECK CAPE TOWN RAILWAY STATION LEFT INTO OSWALD PIROW DRIVE, AT THE LAST ROBOT, TURN RIGHT ONTO N1 OFF-RAMP, ALONG N1 TO BLOEMFONTEIN, WINBURG, SENEKAL, BETHLEHEM TO JOIN HARRISMITH, WHICH BECOMES N3 TO DURBAN LONG DISTANCE TAXI RANK AND RETURN THE SAME ROUTE. OP.8246911. (2) SPENCER S E SE ID NO 7208095247088. (3) DISTRICT: KUILSRIVIER. POSTAL ADDRESS: 33 GROENBERG STREET, GREENFIELD, BLACKHEATH, 7580. (4) NEW APPLICATION. (5) 1 X 16 PASSENGERS. (6) THE CONVEYANCE OF TAXI PASSENGERS. (7) AUTHORITY: CHARTER SERVICE _____ FROM PICK UP POINTS SITUATED AT 33 GROEBERG STREET, GREENFIELD, BLACKHEATH. WITH A RADIUS OF 35KM TO POINTS WITHIN THE RSA AND RETURN ALONG THE SAME ROUTE. OP.8246913. (2) SONDLO RICHARD BONISILE RB ID NO 6410045648081. (3) DISTRICT: CAPE TOWN. POSTAL ADDRESS: P.O. BOX 1076, MILNERTON, 7455. (4) NEW APPLICATION. (5) 1 X 15 PASSENGERS. (6) THE CONVEYANCE OF OTHER. (7) AUTHORITY: TRANSPORTATION OF EMPLOYEES _____ STAFF OF WOOLWORTHS FROM THEIR PLACES OF EMPLOYMENT AT WOOLWORTHS DISTRIBUTION CENTRE SITUATED AT MONTAGUE GARDENS TO THEIR PLACES OF RESIDENCES. TIME TABLE _____ 17H00-07H00

OP.8246914. (2) SONDLO RICHARD BONISILE RB ID NO 6410045648081. (3) DISTRICT: CAPE TOWN. POSTAL ADDRESS: P.O. BOX 1076, MILNERTON, 7455. (4) NEW APPLICATION. (5) 1 X 15 PASSENGERS. (6) THE CONVEYANCE OF OTHER. (7) AUTHORITY: TRANSPORTATION OF EMPLOYEES _____ STAFF OF WOOLWORTHS FROM THEIR PLACES OF EMPLOYMENT AT WOOLWORTHS DISTRIBUTION CENTRE SITUATED AT MONTAGUE GARDENS TO THEIR PLACES OF RESIDENCES. TIME TABLE _____ 17H00-07H00 OP.8246915. (2) SONDLO RICHARD BONISILE RB ID NO 6410045648081. (3) DISTRICT: CAPE TOWN. POSTAL ADDRESS: P.O. BOX 1076, MILNERTON, 7455. (4) NEW APPLICATION. (5) 1 X 15 PASSENGERS. (6) THE CONVEYANCE OF OTHER. (7) AUTHORITY: TRANSPORTATION OF EMPLOYEES STAFF OF WOOLWORTHS FROM THEIR PLACES OF EMPLOYMENT AT WOOLWORTHS DISTRIBUTION CENTRE SITUATED AT MONTAGUE GARDENS TO THEIR PLACES OF RESIDENCES. TIME TABLE _____ 17H00-07H00 OP.8246917. (2) SONDLO RICHARD BONISILE RB ID NO 6410045648081. (3) DISTRICT: CAPE TOWN. POSTAL ADDRESS: P.O. BOX 1076, MILNERTON, 7455. (4) NEW APPLICATION. (5) 1 X 15 PASSENGERS. (6) THE CONVEYANCE OF OTHER. (7) AUTHORITY: TRANSPORTATION OF EMPLOYEES STAFF OF WOOLWORTHS FROM THEIR PLACES OF EMPLOYMENT AT WOOLWORTHS DISTRIBUTION CENTRE SITUATED AT MONTAGUE GARDENS TO THEIR PLACES OF RESIDENCES. TIME TABLE _____ 17H00-07H00 OP.8246920. (2) SONDLO RICHARD BONISILE RB ID NO 6410045648081. (3) DISTRICT: CAPE TOWN. POSTAL ADDRESS: P.O. BOX 1076, MILNERTON, 7455. (4) NEW APPLICATION. (5) 1 X 15 PASSENGERS. (6) THE CONVEYANCE OF OTHER. (7) AUTHORITY: TRANSPORTATION OF EMPLOYEES _____ STAFF OF WOOLWORTHS FROM THEIR PLACES OF EMPLOYMENT AT WOOLWORTHS DISTRIBUTION CENTRE SITUATED AT MONTAGUE GARDENS TO THEIR PLACES OF RESIDENCES. TIME TABLE _____ 17H00-07H00 OP.8246921. (2) JUDITH ELLISTON VAN STER JE ID NO 6211170149089. (3) DISTRICT: STRAND. POSTAL ADDRESS: 42 IRIS WAY, MACASSAR, CAPE TOWN, 7130. (4) NEW APPLICATION. (5) 1 X 13 PASSENGERS. (6) THE CONVEYANCE OF OTHER. (7) AUTHORITY:

SCHOLAR SERVICE

288 No. 35418

FROM PLACE OF RESIDENCE IN NEW MACASSAR, OLD MACASSAR AND MACASSAR VILLAGE TO OAKLAHOMESTEAD PRIMARY SCHOOL AND FIRGROVE PRIMARY SCHOOL AND RETURN. OP.8246922. (2) DANIEL RONALD GORDON DR ID NO 5103035951083. (3) DISTRICT: STRAND. POSTAL ADDRESS: 45 KOEDOE STREET, MACASSAR, CAPE TOWN, 7130. (4) NEW APPLICATION. (5) 1 X 13 PASSENGERS. (6) THE CONVEYANCE OF OTHER. (7) AUTHORITY: SCHOLAR SERVICE _____ FROM PLACE OF BUSINESS IN MACASSAR TO LEARNERS HOMES IN NEW MACASSAR, OLD MACASSAR AND MACASSAR VILLAGE TO THEIR RESPECTIVE SCHOOLS IN SOMERSET WEST, METHODIST PRIMARY SCHOOL AND RETURN. OP.8246923. (2) JEFERY JAPIE PLAATJIES JJ ID NO 5907055144084. (3) DISTRICT: STRAND. POSTAL ADDRESS: 89 RUBENSWEG, MACASSAR, CAPE TOWN, 7130. (4) NEW APPLICATION. (5) 1 X 13 PASSENGERS. (6) THE CONVEYANCE OF OTHER. (7) AUTHORITY: SCHOLAR SERVICE FROM PLACE OF BUSINESS IN MACASSAR TO THE RESIDENCE OF THE LEARNERS IN NEW MACASSAR, OLD MACASSAR AND MACASSAR VILLAGE TO OKLAHOMESTEAD PRIMARY SCHOOL AND RETURN. OP.8246925. (2) JEFERY JAPIE PLAATJIES JJ ID NO 5907055144084. (3) DISTRICT: STRAND. POSTAL ADDRESS: 89 RUBENSWEG, MACASSAR, CAPE TOWN, 7130. (4) NEW APPLICATION. (5) 1 X 14 PASSENGERS. (6) THE CONVEYANCE OF OTHER. (7) AUTHORITY: SCHOLAR SERVICE _____ FROM LEARNERS RESPECTIVE ADDRESS IN OLD MACASSAR VILLAGE TO METHODIST PRIMARY SCHOOL AND GORDON HIGH SCHOOL AND RETURN. OP.8246931. (2) JEFREY JOHN JEFTHAS JJ ID NO 4805245143084. (3) DISTRICT: EERSTE RIVER. POSTAL ADDRESS: 73 ANTHURIUM STREET, MACASSAR, CAPE TOWN, 7130. (4) NEW APPLICATION. (5) 1 X 14 PASSENGERS. (6) THE CONVEYANCE OF OTHER. (7) AUTHORITY: SCHOLAR SERVICE _____ FROM PLACE OF BUSINESS TO LEARNERS HOMES IN EERSTERIVIER, OLD MACASSAR, NEW MACASSAR AND MACASSAR VILLAGE TO ZANDVLEIT HIGH SCHOOL, GORDON HIGH SCHOOL, DANIE ACKERMAN, BOLLAND COLLEGE, SOMERSET WEST PRIMARY SCHOOL AND METHODIST PRIMARY SCHOOL. OP.8246932. (2) COUZENS G A GA ID NO 6012175130086. (3) DISTRICT: KIMBERLEY. POSTAL ADDRESS: 2 KILLARNEY, CUMNOR AVENUE, KENILWORTH, 7708. (4) NEW APPLICATION. (5) 1 X 4 PASSENGERS. (6) THE CONVEYANCE OF OTHER. (7) AUTHORITY: TOURIST SERVICE _ _ _ _ _ _ _ _ _ _ _ _ _ _ _ _ _ _

FROM PICK UP POINTS SITUATED AT 2 KILLARNEY, CUMNOR AVENUE, KENILWORTH, ΙTΗ A PICK UP RADIUS OF 40 KM TO POINTS WITHIN THE RSA AND RETURN ALONG THE SAME ROUTE. OP.8246939. (2) MALAWANA G S GS ID NO 7602021242082. (3) DISTRICT: WYNBERG. POSTAL ADDRESS: ZONE 6 NO 34, LANGA, 7455. (4) NEW APPLICATION. (5) 1 X 16 PASSENGERS. (6) THE CONVEYANCE OF OTHER. (7) AUTHORITY: CHARTER SERVICE _____ FROM PICK UP POINTS SITUATED AT ZONE 6 NO 34, LANGA WITH A PICK UP RADIUS OF 35 KM TO POINTS WITHIN THE RSA AND RETURN ALONG THE SAME ROUTE. OP.8246940. (2) MN MQIKELA MN ID NO 7206225548086. (3) DISTRICT: VREDENBURG. POSTAL ADDRESS: P.O. BOX 1314, VREDENBURG, 7380. (4) ADDITIONAL AUTHORITY, PERMIT NO. 1785624/1 FROM MN MQIKELA MN (14 X PASSENGERS, DISTRICT: VREDENBURG). (5) 1 X 14 PASSENGERS. (6) THE CONVEYANCE OF TAXI PASSENGERS. (7) AUTHORITY: Permit No. 1785624/1 J41 VREDENBURG - ENGCOBO _____ VANAF DIE TAXI STAANPLEK TE VREDENBURG IN STEPHANSTRAAT, REGS IN MARKSTRAAT TOT IN DIE HOOFWEG TOT BY DIE R27 KRUISING, OOR DIE R27 KRUISING NA LANGEBAANWEG, OOR HOPEFIELD NA MOORREESBURG, RIEBEECK WES, TULBAGH, CERES, LAINGSBURG, LEEU GAMKA, ABERDEEN, GRAAFF-REINET, CRADOCK, TARKASTAD, QUEENSTOWN, COFIMVABA NA ENGCOBO TAXI RANK EN TERUG OOR DIESELFDE ROETE. L49 VREDENBURG - MOUNT FLETCHER _____ VANAF VREDENBURG TAXI STAANPLEK TE MARKSTRAAT, REGS IN HOOFSTRAAT VREDENBURG TOT BY DIE R27 KRUISING NA LANGEBAANWEG, HOPEFIELD, MOOREESBURG, RIEBEECK-WES, WOLSELEY OP N1 NA TOUWSRIVIER, LAINGSBURG, LEEU GAMKA NA BEAUFORT WEST, ABERDEEN GRAAF REINET, MIDDELBURG, STEYNBURG, MOLTENO, DORDRECHT, INDWE, ELLIOTDALE, UGIE, MACLEAR NA MOUNT FLETCHER TAXI STAANPLEK EN TERUG OOR DIESELFDE ROETE. L50 VREDENBURG - ELANDSBAAI _____ VANAF VREDENBURG TAXI STAANPLEK TE MARKSTRAAT, REGS IN HOOFSTRAAT VREDENBURG TOT BY LAAIPLEK TOT BY PIKETBERG, LINKS OP N7 NA CITRUSDAL, NA CLANWILLIAM, LINKS NA GRAAF WATER, LAMBERTSBAAI NA ELANDSBAAI EN TERUG. 849 VREDENBURG - LANGEBAAN ------VANAF TAXI STAANPLEK TE JAKOB SADIESTRAAT VREDENBURG, LINKS IN STEPHENSTRAAT, LINKS IN SALDANHAWEG, REGS IN HOOFSTRAAT TOT BY R45, REGS NA SPOORNET HOOFKWARTIERE, LINKS IN R27, REGS IN LANGEBAAN, REGS IN HOOFWEG LANGEBAAN EN TERUG OOR DIESELFDE ROETE. 928 VREDENBURG - ONGEGUND ------VANAF TAXI STAANPLEK TE JAKOB SADIESTRAAT VREDENBURG. LINKS IN SALDANHAWEG. LINKS IN KOOTJIESKLOOFSTRAAT NA LOUWVILLE, REGS IN BREGSIGSTRAAT, LINKS ΙN HOUTKAPPERSTRAAT, LINKS IN VINKSTRAAT, TOT BY SELFBOU SKEMA WOONGEBIED IN PETRUS MEYER RYLAAN, LINKS IN KOOTJIESKLOOFSTRAAT, REGS IN SUIKERBOSLAAN TOT BY SPOORNET WOONBUURT, REGS IN PETUNIASTRAAT TOT BY NAMAKWA SANDS

WOONBUURT, IN LUPINESTRAAT, TERUG IN PETUNIASTRAAT, REGS IN ERIKAWEG, REGS IN ANAMONESTRAAT, REGS IN R45, REGS NA ONGEGUND WOONGEBIED EN TERUG OOR DIESELFDE ROETE. ADDITIONAL AUTHORITY _____ 957 VREDENBURG - CAPE TOWN _____ FROM TAXI RANK IN VREDENBERG, RIGHT INTO JACOB SADIE STREET, LEFT INTO MARKET STREET, RIGHT INTO MAIN RAOD VREDENBERG, ALONG MAIN ROAD TO THE R27 INTERSECTION, RIGHT INTO THE R27, ALONG THE R27 (WEST COAST ROAD) WHICH BECOMES OTTO DU PLESSIS DRIVE, WHICH BECOMES MARINE DRIVE, LEFT INTO TABLEBAY BOULEVARD, LEFT INTO OSWALD PIROW ROAD, RIGHT INTO TOP DECK CAPE TOWN RAILWAY STATION AND RETURN ALONG THE SAME ROUTE. OP.8246941. (2) MFENGU Z Z ID NO 4408225407080. (3) DISTRICT: WYNBERG. POSTAL ADDRESS: E420 PANI ROAD, TOWN 2, KHAYELITSHA, 7347. (4) NEW APPLICATION. (5) 1 X 15 PASSENGERS. (6) THE CONVEYANCE OF OTHER. (7) AUTHORITY: CHARTER SERVICE _____ FROM PICK UP POINTS WITHIN A RADIUS OF 50 KM FORM PLACE OF BUSINESS SITUATED AT E420, PANI ROAD, TOWN 2, KHAYELITSHA, TO POINTS WITHIN THE RSAS AND RETURN ALONG THE SAME ROUTE. OP.8246942. (2) MNENO T T ID NO 8205126443081. (3) DISTRICT: WYNBERG. POSTAL ADDRESS: 41079 SHIYEKA STREET, MAKHAZA, KHAYELITSHA, 7537. (4) NEW APPLICATION. (5) 1 X 15 PASSENGERS. (6) THE CONVEYANCE OF OTHER. (7) AUTHORITY: CHARTER SERVICE FROM PICK UP POINTS WITHIN A RADIUS OF 50 KM FROM PLACE OF BUSINESS SITUATED AT 41079 SHIYEKA STREET, MAKAZA, KHAYELITSHA TO POINTS WITHIN THE RSA AND RETURN ALONG THE SAME ROUTE. OP.8246947. (2) MKHALIPHI P E PE ID NO 4911220636082. (3) DISTRICT: WYNBERG. POSTAL ADDRESS: NO 13 ZONE 12, LANGA, 7455. (4) NEW APPLICATION. (5) 1 X 15 PASSENGERS. (6) THE CONVEYANCE OF OTHER. (7) AUTHORITY: CHARTER SERVICE _____ FROM THE PICK UP POINT WITHIN THE RADIUS OF 50KMS FROM THE PLACE OF BUSINESS WHICH IS SITUATED OF NO. 13 ZONE 12 LANGA TO POINTS WITHIN THE REPUBLIC OF SOUTH AFRICA AND RETURN. OP.8246949. (2) BEYOND REACH ID NO 200405796723. (3) DISTRICT: MONTAGU. POSTAL ADDRESS: 47 PIET RETIEF STREET, MONTAGU, MONTAGU, 6720. (4) NEW APPLICATION. (5) 1 X 25 PASSENGERS. (6) THE CONVEYANCE OF PERSONS ON A PARTICULAR BUS ROUTE. (7) AUTHORITY: TOURIST SERVICE _____ FROM PICK UP POINTS WITHIN A RADIUS OF 200KM FROM PLACE OF BUSINESS SITUATED AT MONTAGUE TO POINTS WITHIN THE REPUBLIC OF SOUTH AFRICA AND RETURN.

OP.8246951. (2) G.A.B.S. (PTY) LTD ID NO 920123407. (3) DISTRICT: GANYESA. POSTAL ADDRESS: P.O. BOX 1795, CAPE TOWN, 8000. (4) NEW APPLICATION. (5) 1 X 91 PASSENGERS. (6) THE CONVEYANCE OF PERSONS ON A PARTICULAR BUS ROUTE. (7) AUTHORITY: BUS ROUTES: ********* PASSENGERS AND THEIR PERSONAL EFFECTS, LUGGAGE AND PARCELS WITHIN THE MAGISTERIAL DISTRICTS OF THE CAPE, WYNBERG, BELLVILLE, SIMONSTOWN, GOODWOOD AND KUILSRIVER AND PASSENGERS AND THEIR PERSONAL EFFECTS, LUGGAGE AND PARCELS OVER THE FOLLOWING ROUTES CITY - BLOUBERG - MELKBOSSTRAND - FROM RIEBEECK STREET, ADDERLEY STREET, HEERENGRACHT, HERTZOG BOULEVARD, PIROW STREET, NATIONAL ROAD, MARINE DRIVE, PAARDEN ISLAND ROAD, CARLISLE STREET, NEPTUNE STREET, SERVICE ROAD, SECTION STREET, KOEBERG ROAD TO KILLARNEY, THEN BLOUBERG MAIN ROAD, OTTO DU PLESSIS DRIVE, SIR DAVID BAIRD DRIVE, BLOUBERG, THEN ALONG SIR BAIRD DRIVE, OTTO DU PLESSIS DRIVE, 11TH AVENUE (MELKBOSSTRAND), MOSTERT STREET, TO TERMINUS ΤN 6TH AVENUE: RETURNING VIA 6TH AVENUE, OTTO DU PLESSIS DRIVE, THEN SAME ROUTE AS FAR AS HEERENGRACHT, HANS STRIJDOM AVENUE, LONG STREET TO RIEBEECK STREET. SCOTTSDENE (KRAAIFONTEIN) - HOCROFT FARM - DURBANVILLE FROM SCOTTSDENE (KRAAIFONTEIN) ALONG THE OLD PAARL ROAD LEFT INTO AND ALONG THE FISANTEKRAAL - AGTER PAARL ROAD THEN LEFT INTO AND ALONG THE MALMESBURY - DURBANVILLE ROAD TO A TERMINAL POINT IN DURBANVILLE. RETURN VIA THE SAME ROUTE BELLVILLE STATION - KRAAIFONTEIN - SCOTTSDENE AND DE NOVO FROM BLANCKENBERG STREET AND/OR CHARL MALAN STREET ALONG RAILWAY STREET, WILSHAMER STREET, CHARL MALAN STREET, DURBAN STREET, VOORTREKKER ROAD, OLD PAARL ROAD, AS FAR AS DE NOVO - RETURNING VIA OLD PAARL ROAD, VOORTREKKER ROAD, DURBAN STREET, RAILWAY STREET, BLANCKENBERG STREET AND WILSHAMMER STREET TO CHARL MALAN STREET. BELLVILLE STATION - BLACKHEATH - LAYMORE FARM FROM BELLVILLE STATION, VIA SOUTH STREET, BLANCKENBERG STREET, WILSHAMMER STREET, CHARL MALAN STREET, VOORTREKKER ROAD, STRAND ROAD, STATION ROAD TO KUILS RIVER STATION, RETURNING TO STRAND ROAD AND CONTINUING AS FAR AS: A. JUNCTION OF WIMBLEDON ROAD, THEN ALONG WIMBLEDON ROAD TO B.M.C. MOTOR COMPANY WORKS, RETURNING VIA SAME ROUTE TO BELLVILLE STATION. B. LAYMORE FARM, RETURNING VIA SAME ROUTE TO BELLVILLE STATION. EERSTE RIVER - KLEINVLEI FROM EERSTE RIVER STATION VIA THE STRAND ROAD THEN ALONG KLEINVLEI STREET AND KEEROM STREET TO A POINT AT THE END OF THE EXISTING KEEROM STREET NEAR

ITS INTERSECTION WITH PROTEA AVENUE. RETURN VIA THE SAME ROUTE TO EERSTE RIVER STATION. MOWBRAY - CALTEX REFINERY - POTSDAM ********************************* FROM MOWBRAY VIA DURBAN ROAD, KLIPFONTEIN ROAD, ATHLONE, KLIPFONTEIN ROAD. VANGUARD DRIVE, GUNNERS CIRCLE, VANGUARD DRIVE AND BOUNDARY ROAD AND MALMESBURY NATIONAL ROAD (N7), TO CALTEX (AFRICA) LIMITED REFINERY AND POTSDAM. KILLARNEY - NUCLEAR POWER STATION AT DUINEFONTEIN FROM THE CAMBRIDGE HOTEL, MILNERTON VIA KOEBERG ROAD TO KILLARNEY THEN VIA BLOUBERG MAIN ROAD, OTTO DU PLESSIS DRIVE, SIR DAVID BAIRD DRIVE, BLOUBERG THEN ALONG SIR DAVID BAIRD DRIVE, OTTO DU PLESSIS DRIVE, 11TH AVENUE (MELKBOSSTRAND) MOSTERT STREET AS FAR AS MELKBOSSTRAND TERMINUS IN 6TH AVENUE THEN ALONG THE DUINEFONTEIN ROAD AS FAR AS THE NUCLEAR POWER STATION AT DUINEFONTEIN. RETURN VIA THE SAME ROUTE. HANOVER PARK - FIRGROVE (DIRECT) ****************************** FROM FIRGROVE STATION ROAD, INTO VOORTREKKER ROAD PASS FAURE STATION, LEFT INTO THE STELLENBOSCH NATIONAL ROAD, RIGHT INTO OLD STRAND ROAD, LEFT INTO THE KUILS RIVER NATIONAL ROAD, RIGHT INTO THE SWARTKLIP ROAD, OVER THE RAILWAY CROSSING TO CROSSROADS AT PHILIPPI. ALONG LANSDOWNE ROAD INTO HANOVER PARK AVENUE, SURRAN ROAD, STONELANDS ROAD, LONSTON ROAD, TO A TERMINAL POINT IN LANSPORT ROAD, HANOVER PARK TERMINUS. RETURN VIA THE SAME ROUTE. FIRGROVE - HANOVER PARK (VIA COAST ROAD) FROM FIRGROVE STATION VIA OLD STRAND ROAD LEFT INTO AND ALONG STELLENBOSCH ROAD OVER NATIONAL ROAD (N2) BRIDGE INTO THE COASTAL ROAD (BADEN POWELL DRIVE) RIGHT INTO AND ALONG SWARTKLIP ROAD LEFT INTO LANSDOWNE ROAD RIGHT INTO HEIN ROAD LEFT INTO LANSDOWNE ROAD AS FAR AS HANOVER PARK TERMINUS. RETURN VIA THE SAME ROUTE. DASSENBERG - KILLARNEY FROM DASSENBERG - SIDING AND CHATSWORTH ALONG THE LOCAL ROAD TO ITS INTERSECTION WITH CAPE TOWN/MALMESBURY NATIONAL ROAD (N7) ALONG THE NATIONAL ROAD TO ITS INTERSECTION WITHIN THE ROAD LEADING TO POTSDAM. THROUGH POTSDAM TO AN INTERCHANGE POINT AT KILLARNEY. RETURN VIA SAME ROUTE. KILLARNEY - HANOVER PARK FROM KILLARNEY VIA KOEBERG ROAD, PLATTERKLOOF ROAD, MALMESBURY NATIONAL ROAD (N7), VANGUARD DRIVE, HEIN ROAD AND LANSDOWNE ROAD TO HANOVER PARK TERMINUS. RETURN VIA SAME ROUTE. DASSENBERG SIDING - CAPE TOWN VIA NATIONAL ROAD FROM DASSENBERG SIDING VIA CHATSWORTH AND GROENRIVIER ONTO AND ALONG THE NATIONAL ROAD (N7), KOEBERG ROAD, VOORTREKKER ROAD, ALBERT ROAD, RUSSEL STREET, SIR LOWRY ROAD, PIROW STREET OVER PIROW BRIDGE TO TERMINAL POINT ON THE CAPE TOWN GOLDEN ACRE. RETURN VIA THE SAME ROUTE, SUBJECT TO THE

CONDITION THAT ON THE FORWARD JOURNEY TO CAPE TOWN NO PASSENGERS BE PICKED UP ALONG THE NATIONAL ROAD (N7) AND ON THE RETURN JOURNEY FROM CAPE TOWN NO PASSENGERS BE SET DOWN ALONG THE NATIONAL ROAD (N7). MALMESBURY ROUTE DESCRIPTION: ***** A) MALMESBURY VIA ABBOTSDALE/KILLARNEY - CAPE TOWN DEPART MALMESBURY TERMINUS IN ZAMIA STREET, LEFT JAKARANDA, LEFT UNKNOWN STREET, LEFT IRIS, RIGHT GARDENIA, RIGHT HANEKOM, LEFT LEEUBEKKIE, LEFT HIVICUS, RIGHT GARDENIA, LEFT FRAISIA, LEFT ACRELAAN, RIGHT JAKARANDA, RIGHT ACACIA, LEFT DISIA, RIGHT ABBOTSDALE ROAD, LEFT N7, RIGHT POTSDAM, KOEBERG ROAD, (VIA KILLARNEY) KOEBERG ROAD, RIGHT VOORTREKKER ROAD, RIGHT AROUND SALT RIVER TRAFFIC CIRCLE INTO ALBERT ROAD, NEWMARKET ROAD, STRAND STREET EXT., LEFT BUITEKANT STREET TO CAPE TOWN, GOLDEN ACRE. B) CAPE TOWN - MALOMESBURY VIA KILLARNEY/ABBOTSDALE DEPART FROM CAPE GOLDEN ACRE, TO BUITEKANT STREET RIGHT STRAND STREET EXT, NEWMARKET ROAD, ALBERT ROAD, INTO SALT RIVER TRAFFIC CIRCLE ARUND LEFT VOORTREKKER ROAD, LEFT KOEBERG ROAD (VIA KILLARNEY) KOEBERG ROAD, POTSDAM, LEFT N7 RIGHT ABBOTDALE ROAD, LEFT DISIA, RIGHT ACACIA, LEFT JAKARANDA, LEFT ACRELAAN RIGHT FRAISIA RIGHT GARDENIA LEFT HIVICUS, RIGHT LEEUBEKKIE RIGHT HANEKOM LEFT GARDENIA, LEFT IRIS, RIGHT UNKNOWN STREET, RIGHT JAKARANDA, RIGHT ZAMIA STREET, TO MALMESBURY TERM. C) CAPE TOWN - WESBANK (MALMESBURY) VIA KILLARNEY/ABBOTSDALE DEPART FROM CAPE TOWN TO BUITEKANT STREET RIGHT, RIGHT STRAND STREET EXT., NEWMARKET ROAD, ALBERT ROAD, INTO SALT RIVER TRAFFIC CIRCLE AROUND LEFT VOORTREKKER ROAD, LEFT KOEBERG (VIA KILLARNEY) KOEBERG ROAD, POTSDAM, LEFT N7 RIGHT ABBOTSDALE ROAD, LEFT DISIA, RIGHT ACACIA, LEFT JAKARANDA, LEFT ACRELAAN, RIGHT FRAISIA, RIGHT GARDENIA, LEFT HIVICUS, RIGHT LEEUBEKKIE, RIGHT HANEKOM, LEFT GARDENIA, LEFT IRIS, RIGHT UNKNOWN STREET, RIGHT JAKARANDA, RIGHT ZAMIA STREET, IN VIA MALMESBURY TERM VIA IRIS ROAD, ALPHA. RIGHT MYRTLE ROAD, RIGHT THEN WESTBANK PARKING AREA. D) WESBANK (MALMESBURY) - CAPE TOWN VIA ABBOTSDALE/KILLARNEY DEPART FROM WESBANK PARKING AREA, THEN LEFT MYRTLE ROAD, RIGHT ALPHA, TRIS ROAD VIA MALMESBURY TERMINUS IN ZAMIA STREET, LEFT JAKARANDA, LEFT UNKNOWN STREET, LEFT IRIS, RIGHT GARDENIA, RIGHT HANEKOM, LEFT LEEUBEKKIE, LEFT HIVICUS, RIGHT GARDENIA, LEFT FRAISIA, LEFT ACRELAAN, RIGHT JAKARANDA, RIGHT ACACIA, LEFT DISIA, RIGHT ABBOTSDALE ROAD, LEFT N7, RIGHT POTSDAM, KOEBERG ROAD, (VIA KILLLARNEY) KOEBERG ROAD, RIGHT VOORTREKKER ROAD, RIGHT AROUND SALT RIVER TRAFFIC CIRCLE INTO ALBERT ROAD, NEWMARKET ROAD, STRAND STREET EXT., LEFT BUITEKANT STREET TO CAPE TOWN GOLDEN ACRE. E) MALMESBURY - A.D.E. VIA ABBOTSDALE/KALBASKRAAL/ATLANTIS IND DEPART MALMESBURY TERMINUS IN ZAMIA STREET, LEFT JAKARANDA, LEFT UNKNOWN STREET, LEFT IRIS, RIGHT GARDENIA, RIGHT HANEKOM, LEFT LEEUBEKKIE, LEFT HIVICUS, RIGHT GARDENIA, LEFT FRAISIA, LEFT ACRELAAN, RIGHT JAKARANDA,

RIGHT ACACIA, LEFT DISIA, RIGHT ABBOTSDALE ROAD, LEFT N7, LEFT INTO KALBASKRAAL ROAD, THEN RETURN VIA KALBASKRAAL ROAD TOWARDS N7, THEN TURN LEFT ONTO N7, RIGHT KLEIN DASSENBERG DRIVE, RIGHT MELKBOS (ATLANTIS IND), LEFT CHRISTOPHER STARKE, THEN ACROSS CHAREL UYS INTO CHRISTOPHER STARKE, LEFT JOHN VAN NIEKERK, THEN OVER CHAREL UYS INTO JOHAN VAN NIEKERK, THEN RIGHT NEIL HARE, RIGHT CHARLES PIERS, RIGHT VIA WILLIAM GOURLAY TO A.D.E. F) A.D.E. MALMESBURY VIA ATLANTIS IND/KALBASKRAAL/ABBOTSDALE DEPART FROM A.D.E. TO GOURLAY WILLIAM VIA LEFT CHARLES PIERS, LEFT NEIL HARE, THEN LEFT JOHN VAN NIEKERK, INTO CHAREL UYS, THEN OVER JOHAN VAN NIEKERK, CHRISTOPHER STARKE, INTO CHAREL UYS, THEN CHRISTOPHER STARKE, RIGHT (ATLANTIS IND) MELKBOS LEFT KLEIN DASSENBERG DRIVE, LEFT N7 ONTO TURN RIGHT N7 RIGHT TOWARDS KALBASKRAAL ROAD, VIA THEN RETURN RIGHT ABBOTSDALE ROAD, LEFT DISIA, RIGHT ACACIA, LEFT JAKARANDA, LEFT ACRELAAN, RIGHT FRAISIA, RIGHT GARDENIA, LEFT HIVICUS, RIGHT LEEUBEKKIE RIGHT HANEKOM, LEFT GARDENIA, LEFT IRIS, RIGHT UNKNOWN STREET, JAKARANDA, RIGHT ZAMIA STREET, TO MALMESBURY TERM. G) MALMESBURY VIA ABBOTSDALE/KALBASKRAAL/KILLARNEY - CAPE TOWN DEPART MALMESBURY TERMINUS IN ZAMIA STREET, LEFT JAKARANDA, LEFT UNKNOWN STREET, LEFT IRIS, RIGHT GARDENIA, RIGHT HANEKOM, GARDENIA, RIGHT HANEKOM, LEFT LEEUBEKKIE, LEFT HIVICUS, RIGHT GARDENIA, LEFT FRAISIA, LEFT ACRELAAN, RIGHT JAKARANDA, RIGHT ACACIA, LEFT DISIA, RIGHT ABBOTSDALE ROAD, LEFT Ν7, RIGHT POTSDAM, KOEBERG ROAD, (VIA KILLARNEY) KOEBERG ROAD, RIGHT VOORTREKKER ROAD, RIGHT AROUND SALT RIVER TRAFFIC CIRCLE INTO ALBERT ROAD, NEWMARKET ROAD, STRAND STREET EXT., LEFT BUITEKANT STREET TO CAPE TOWN GOLDEN ACRE. H) CAPE TOWN - MALMESBURY VIA KILLARNEY / KALBASKRAAL / ABBOTSDALE DEPART FROM CAPE TOWN GOLDEN ACRE TO BUITEKANT STREET, RIGHT STRAND STREET, EXT NEWMARKET ROAD, ALBERT ROAD, INTO SALT RIVER TRAFFIC CIRCLE AROUND LEFT VOORTREKKER ROAD, LEFT KOEBERG ROAD, (VIA KILLARNEY) KOEBERG ROAD, POTSDAM LEFT N7 RIGHT ABBOTSDALE ROAD, LEFT DISIA LEFT JARKANDA, RIGHT ACRELAAN, RIGHT FRAISIA, RIGHT GARDENIA LEFT HIVICUS, RIGHT LEEUBEKKIE, RIGHT HANEKOM, LEFT GARDENIA, LEFT IRIS RIGHT UNKNOWN STREET, RIGHT JAKARANDA, RIGHT ZAMIA STREET, TO MALMESBURY TERM. I) MALMESBURY - PHILIDELHIA DEPART MALMESBURY TERMINUS VIA MALMESBURY MAIN ROAD, LEFT OLD MAMRE/DARLING ROAD, LEFT PHILAPDELPHIA ROAD TO PHILADELPHIA TERMINUS. J) PHILADELPHIA - MALMESBURY ****** DEPART FROM RIGHT PHILAPDELPHIA ROAD TO PHILADELPHIA TERMINUS, RIGHT OLD MAMRE/DARLING ROAD, MALMESBURY TERMINUS VIA MALMESBURY MAIN ROAD. K) MALMESBURY - DASSENBERG VIA ABBOTSDALE/KALBASKRAAL DEPART MALMESBURY TERMINUS IN ZAMIA STREET, LEFT JAKARANDA, LEFT UNKNOWN

STREET, LEFT IRIS, RIGHT GARDENIA, RIGHT HANEKOM, LEFT LEEUBEKKIE, LEFT

HIVICUS, RIGHT GARDENIA, LEFT FRAISIA, LEFT ACRELAAN, RIGHT JAKARANDA, RIGHT ACACIA, LEFT DISIA, RIGHT ABBOTSDALE ROAD, RIGHT N7 LEFT DASSENBERG MAIN ROAD TO DASSENBERG TERMINUS L) DASSENBERG - MALMESBURY ********************* DEPART FROM DASSENBERG TERM TO DASSEBERG MAIN ROAD, RIGHT DARLING ROAD/OLD MAMRE INTO MALMESBURY ROAD, VIA MALMESBURY. M) MALMESBURY - DASSENBERG DEPART MALMESBURY TERMINUS VIA MALMESBURY ROAD LEFT INTO OLD MAMRE/DARLING ROAD, LEFT DASSENBERG MAIN ROAD TO DASSENBERG TERMINUS. N) CHATSWORTH VIA DASSENBERG - MALMESBURY DEPART CHATSWORTH TERMINUS IN QUEENS ROAD, LEFT HUDSONSEN ROAD, RIGHT 1ST AVENUE, LEFT MALMESBURY ROAD, RIGHT LINKS, RIGHT MOUNTVIEW ROAD, RIGHT 2NDAVENUE, LEFT ABBOT STREET, RIGHT 5TH AVENUE INTO CHATSWORTH MAIN ROAD, LEFT DASSENBERG MAIN ROAD, LEFT N7, VIA MALMESBURY ROAD TO MALMESBURY TERMINUS. O) MALMESBURY - CHATSWORTH VIA DASSENBERG DEPART FROM MALMESBURY TERMINUS TO MALMESBURY ROAD VIA N7 RIGHT DASSENBERG MAIN ROAD, RIGHT CHARTWORTH MAIN ROAD, INTO 5TH AVENUE, LEFT ABBOT STREET, RIGHT 2ND AVENUE LEFT MOUNTVIEW ROAD LEFT LINKS, LEFT MALMESBURY ROAD, RIGHT 1ST AVENUE, LEFT HUDSONSEN ROAD, RIGHT QUEENS ROAD, IN CHATWORTH TERM. P) DARLING - MALMESBURY ***** DEPART DARLING TERMINUS IN 17TH AVENUE, LEFT DURBAN ROAD, LEFT CALEDON, RIGHT CHURCH STREET, LEFT INTO OLD MAMRE/DARLING STREET, LEFT MALMESBURY ROAD TO TERMINUS. Q) MALMESBURY - DARLING ******* DEPART FROM TERMINUS TO MALMESBURY RIGHT DARLING/OLD MAMRE INTO RIGHT CHURCH STREET LEFT CALEDON, RIGHT DURBAN ROAD, RIGHT 17TH AVENUE DARLING TERMINUS. MALMESBURY - CAPE TOWN ***************** NOT MORE THAN 15 RESIDENTS OF MALMESBURY AND KALBASKRAAL AND RESIDENTS OF MALMESBURY, ABBOTSDALE, KALBASKRAAL AND VAN SCHOORSDRIF - EMPLOYED OR AT SCHOOL IN CAPE TOWN AND VICINITY - BETWEEN WESBANK, MALMESBURY AND THE STATION DECK, CAPE TOWN VIA - THE SAME ROUTE. ABBOTSDALE - CAPE TOWN FROM MALMESBURY ALONG NATIONAL ROAD, AS FAR AS ROAD LEADING TO ABBOTSDALE. THEN THROUGH ABBOTSDALE AND KALBASKRAAL BACK INTO AND ALONG THE NATIONAL ROAD, TYGERVALLEY ROAD, KOEBERG ROAD, THROUGH MILNERTON AND BROOKLYN INTO MAITLAND THEN VIA VOORTREKKER ROAD, ALBERT ROAD, RUSSEL STREET, SIR LOWRY ROAD AND PIROW STREET, TO TERMINAL POINT ON THE CAPE TOWN STATION DECK. RETURNING VIA THE SAME ROUTE AS FAR AS THE TERMINAL POINT IN ABBOTSDALE, THEN BACK ONTO AND ALONG THE OLD CAPE TOWN/MALMESBURY ROAD INTO MALMESBURY.

PHILADELPHIA - CAPE TOWN FROM MALMESBURY ALONG THE OLD MALMESBURY/CAPE TOWN ROAD AS FAR AS THE ROAD LEADING INTO ABBOTSDALE - RETURNING TO MALMESBURY VIA THE SAME ROUTE AND THEN VIA NATIONAL ROAD, THROUGH PHILADELPHIA TO VAN SCHOORSDRIFT, THEN VTA STEELWATER AND KALKFONTEIN, BACK ONTO AND ALONG THE NATIONAL ROAD AND KOEBERG ROAD, THROUGH MILNERTON INTO MAITLAND, THEN VIA VOORTREKKER ROAD, ALBERT ROAD, RUSSEL STREET, SIR LOWRY ROAD AND PIROW STREET TO TERMINAL POINT ON THE CAPE TOWN STATION DECK. RETURNING VIA THE SAME ROUTE AS FAR AS THE TERMINAL POINT IN ABBOTSDALE THEN BACK ONTO AND ALONG THE NATIONAL ROAD INTO MALMESBURY. KALBASKRAAL - CAPE TOWN FROM MALMESBURY ALONG OLD MALMESBURY/CAPE TOWN ROAD INTO ABBOTSDALE THEN RETURNING TO AND ALONG SAME ROAD THROUGH KALBASKRAAL ONTO AND ALONG THE NATIONAL ROAD, TIGERVALLEY ROAD AND KOEBERG ROAD, THROUGH MILNERTON INTO MAITLAND THEN VIA VOORTREKKER ROAD, ALBERT ROAD, RUSSEL STREET, SIR LOWRY ROAD, PIROW STREET TO TERMINAL POINT ON THE CAPE TOWN STATION DECK. RETURNING VIA THE SAME ROUTE. MALMESBURY - CAPE TOWN (NATIONAL ROAD) FROM MALMESBURY ALONG NATIONAL ROAD AND KOEBERG ROAD, THROUGH MILNERTON INTO MAITLAND THEN VIA VOORTREKKER ROAD, ALBERT ROAD, RUSSEL STREET, SIR LOWRY ROAD, PIROW STREET TO TERMINAL POINT ON THE CAPE TOWN STATION DECK. RETURN VIA THE SAME ROUTE. MAMRE - CAPE TOWN (VIA PELLA) -***** FROM MAMRE VIA MAMRE LOCAL ROAD, DARLING ROAD AND MISSION ROAD TO PELLA, BACK ONTO AND ALONG THE DARLING ROAD AND CAPE TOWN/MALMESBURY NATIONAL ROAD, ALONG NATIONAL ROAD AND KOEBERG ROAD THROUGH POTSDAM, KILLARNEY, MILNERTON AND BROOKLYN ONTO VOORTREKKER ROAD, NEWMARKET STREET, RUSSEL STREET, SIR LOWRY ROAD, PIROW STREET, OVER PIROW BRIDGE TO TERMINAL POINT ON CAPE TOWN STATION DECK. RETURN VIA THE SAME ROUTE. MAMRE - CAPE TOWN VIA PELLA, PAARL/CAPE TOWN AND MALMESBURY/CAPE TOWN NATIONAL ROAD: ** FROM MAMRE VIA LOCAL ROAD, DARLING ROAD AND MISSION ROAD INTO PELLA, THEN VIA DARLING ROAD, MALMESBURY/CAPE TOWN NATIONAL ROAD, PAARL/CAPE TOWN NATIONAL ROAD, KOEBERG ROAD, VOORTREKKER ROAD, ALBERT ROAD, NEWMARKET STREET, RUSSEL STREET, SIR LOWRY ROAD, PIROW STREET OVER PIROW BRIDGE TO CAPE TOWN STATION DECK. RETURN VIA THE SAME ROUTE. MAMRE - CAPE TOWN (VIA MELKBOSSTRAND) FROM MAMRE VIA MAMRE LOCAL ROAD AND DARLING ROAD TO ITS INTERSECTION WITH CAPE TOWN/DARLING ROAD, ALONG MELKBOSSTRAND/DARLING ROAD TO MELKBOSSTRAND, THEN ALONG THE COAST ROAD TO BLOUBERGSTRAND, THEN VIA KILLARNEY, MILNERTON AND BROOKLYN ONTO VOORTREKKER ROAD AT MAITLAND, CONTINUING ALONG VOORTREKKER ROAD, ALBERT ROAD, NEWMARKET STREET, RUSSEL STREET, SIR LOWRY ROAD, PIROW STREET OVER PIROW BRIDGE TO TERMINAL POINT ON THE CAPE TOWN STATION DECK. RETURN VIA THE SAME ROUTE. MAMRE - CAPE TOWN (VIA DASSENBERG, CHATSWORTH AND ADDERLEY ROAD)

FROM MAMRE VIA SAXONWORLD, CHATSWORTH AND DASSENBERG ONTO NATIONAL ROAD, THEN VIA PHILADELPHIA, ADDERLEY ROAD, DURBANVILLE, BELLVILLE, VOORTREKKER ROAD, ALBERT ROAD, NEWMARKET STREET, RUSSEL STREET, SIR LOWRY ROAD, PIROW STREET OVER PIROW BRIDGE TO TERMINAL POINT ON THE CAPE TOWN STATION DECK. RETURN VIA THE SAME ROUTE. DARLING - MAMRE - CAPE TOWN (VIA PAARDEN EILAND) FROM TERMINAL POINT AT THE ENTRANCE TO THE TOWNSHIP AT DARLING, THROUGH MAMRE ALONG DARLING ROAD TO ITS JUNCTION WITH THE MALMESBURY/CAPE TOWN NATIONAL ROAD, THEN VIA POTSDAM, KILLARNEY, MILNERTON, KOEBERG ROAD, WYATT STREET (PAARDEN EILAND) SECTION STREET, MARINE DRIVE, TABLE BAY BOULEVARD (WOODSTOCK), LOWER CHURCH STREET, NEW MARKET STREET, RUSSEL STREET, SIR LOWRY ROAD, PIROW STREET, PIROW BRIDGE TO TERMINAL POINT ON CAPE TOWN STATION DECK. RETURN VIA THE SAME ROUTE. NYANGA/GUGULETU TO CALTEX REFINERY/POTSDAM FROM NYANGA TERMINUS VIA GUGULETU AND ROADS NY6 AND NY1 TO KLIPFONTEIN ROAD THEN VIA: (A) VANGUARD DRIVE (AND LANGA) AND GUNNERS CIRCLE; AND/OR (B) NYANGA WEST ROAD, BOUNDARY ROAD, VANGUARD DRIVE, MALMESBURY NATIONAL ROAD TO CALTEX (AFRICA) LIMITED REFINERY AND POTSDAM AND RETURN VIA THE SAME ROUTE. MFULENI TO KUILS RIVER STATION VIA BLACKHEATH STATION: ROUTE A:- FROM MFULENI TOWNSHIP VIA UNNAMED ACCESS ROAD. FROM TOWNSHIP, UNNAMED ROAD, UNNAMED ROAD, UNNAMED ROAD, UNNAMED ROAD, UNNAMED ROAD, UNNAMED ROAD, MAIN ROAD, CAMPAGNE STREET, FABRIEK STREET, UNNAMED ROAD, SAMMY ROAD, STATION ROAD. RETURN VIA THE SAME ROUTE. ROUTE B - MFULENI TO KUILS RIVER STATION VIA NOOIENSFONTEIN ROAD - FROM MFULENI TOWNSHIPS VIA UNNAMED ROAD. FROM TOWNSHIPS, UNNAMED ROAD, NOOIENSFONTEIN ROAD, RAILWAY BRIDGE, DE KUILERN STREET, MURRAY STREET, UNNAMED ROAD, SAMMY ROAD, STATION ROAD. RETURN VIA THE SAME ROUTE. ROUTE C: - MFULENI - NYANGA AND GUGULETU - FROM MFULENI VIA UNNAMED ROAD, THEN ALONG OLD STRAND - CAPE TOWN ROAD TO ITS JUNCTION WITH NATIONAL ROAD N2 AT SWARTKLIP JUNCTION. THEN VIA NATIONAL ROAD N2 AS FAR AS BORCHARDS QUARRY ROAD. THEN ALONG BORCHARDS QUARRY ROAD, NY108, OWEN DRIVE, MILLERS STREET, ZWELITSHA DRIVE, SITHANDATU AVENUE, TERMINUS STREET, NY78, NY1, NY109 TO TERMINUS AT HEIDEVELD STATION. RETURN JOURNEY VIA THE SAME ROUTE. ROUTE D - MFULENI - FAURE - FROM MFULENI VIA UNNAMED ROAD THEN ALONG OLD CAPE TOWN - STRAND ROAD AS FAR AS FAURE. RETURN VIA THE SAME ROUTE. KHAYELITSHA - SOMERSET WEST FROM KHAYELITSHA BUS TERMINUS VIA KHAYELITSHA, LINK ROAD TO SITE C (SITE SERVICE CAMP), THROUGH SITE C TO SWARTKLIP ROAD, RIGHT ONTO KUILS RIVER FREEWAY, ONTO N2 TOWARDS SOMERSET WEST, LEFT R44, RIGHT MAIN ROAD, RIGHT CHURCH STREET TO SOMERSET WEST BUS TERMINUS. RETURN OVER THE REVERSE OF THE ABOUT ROUTE. ATLANTIS ******* A) ATLANTIS - SAXONSEA (INTERNAL) ***** FROM C/O STARKE AND C. UYS VIA C UYS, KERRIA STREET, GARDENIA STREET, OVER

CHAREL UYS STREET INTO GARDENIA STREET, GROSVENORE, PALMER, MEERMIN, REYGERSDAL, CHAREL UYS, SAMPSON RIGHT AROUND WESFLEUR, ANNA LANE VIA GROSVENOR TO SAXONSEA TERMINUS AND RETURN. B) ATLANTIS - CNR HEIN AND KLIPFONTEIN ROAD, CAPE TOWN METROPOLITAN AREA ** DEPART SAXONSEA TERMINUS, GROSVENOR, ANNA LANE, BRUTUS, CHAREL UYS, REYGERSDAL, MEERMIN, PALMER AVENUE, GROSVENOR INTO GARDENIA, KERRIA, CHAREL UYS, DASSENBERG DRIVE, WESTCOAST ROAD, BLAAUWBERG (VIA TABLE VIEW SHOPPING CENTRE), KOEBERG ROAD, (VIA KILLARNEY TERMINUS), MONTAGUE DRIVE, BOSMANDAM ROAD, N7, VANGUARD DRIVE, KLIPFONTEIN ROAD, HEINS ROAD, LANSDOWNE ROAD, OTTERY ROAD, LONEDOWN ROAD, STONELANDS ROADS, SURREN ROAD, HANOVER PARK TERMINUS AND RETURN. C) ATLANTIS (WESFLEUR) - MAMRE AND RETURN FROM A.D.E. VIA WILLIAM GOURLAY, CHARLES PIERS, NIEL HARE ROAD, JOHN VAN NIEKERK STREET, CHAREL UYS DRIVE, CHRISTOPHER STARKE, CHAREL UYS DRIVE, OLD MAMRE/DARLING ROAD, MAMRE MAIN ROAD, AROUND TRAFFIC CIRCLE, ENON ROAD, PARADISE ROAD, SILVERSTREAM ROAD, TO CNR. OLD MAMRE/DARLING ROAD AND RETURN. D) ATLANTIS (WESFLEUR) - MALMESBURY AND RETURN FROM A.D.E. VIA WILLIAM GOURLAY, CHARLES PIERS, NIEL HARE ROAD, JOHN VAN NIEKERK STREET, CHAREL UYS, JOHAN VAN NIEKERK STREET, CHRISTOPHER STARKE, CHAREL UYS, MELKBOS STREET (ATLANTIS INDUSTRIA), KLEIN DASSENBERG DRIVE, Ν7 TOWARDS KALBASKRAAL ROAD, ONTO KALBASKRAAL ROAD, N7, ABBOTSDALE ROAD, DISIA STREET, ACACIA STREET, JAKARANDA STREET, ACRELAAN, FRAISIA STREET, GARDENIA STREET, HIVICUS STREET, LEEUBEKKIE STREET, HANEKOM STREET, GARDENIA STREET, IRIS STREET, JAKARANDA STREET, ZAMIA STRAAT, MALMESBURY TERMINUS AND RETURN. TO AND FROM MITCHELLS PLAIN A) MITCHELLS PLAIN - NYANGA STATION FROM THE TERMINUS IN MITCHELLS PLAIN (TOWN CENTRE), EISLEBEN ROAD OR WELTEVREDEN ROAD, LANSDOWNE ROAD, DUINEFONTEIN ROAD, NYANGA STATION AND RETURN. B) MITCHELLS PLAIN - MANNENBERG TERMINUS MITCHELLS PLAIN TERMINUS (TOWN CENTRE), EISLEBEN ROAD OR WELTEVREDEN ROAD. LANSDOWNE ROAD, VYGEKRAAL STREET, MANENBERG TERMINUS AND RETURN. C) MITCHELLS PLAIN - BLUE WATERS HOLIDAY RESORT FROM TERMINUS IN MITCHELLS PLAIN (TOWN CENTRE), VIA SWARTKLIP ROAD TO THE MUNICIPAL OFFICE IN BLUE WATERS HOLIDAY RESORT AND RETURN. D) MITCHELLS PLAIN - SWARTKLIP INDUSTRIA FROM TERMINUS IN MITCHELLS PLAIN (TOWN CENTRE) VIA MORGENSTER TO THE TERMINUS AT SWARTKLIP INDUSTRIA AREA AND RETURN.

E) MITCHELLS PLAIN - CROSSROADS FROM TERMINUS IN MITCHELLS PLAIN (TOWN CENTRE) VIA EISLEBEN ROAD TO TERMINUS IN CROSSROADS AND RETURN. F) MITCHELLS PLAIN TERMINUS - MITCHELLS PLAIN RAILWAY STATION BETWEEN TERMINUS IN MITCHELLS PLAIN (TOWN CENTRE) AND THE RAILWAY STATION IN MITCHELLS PLAIN AND RETURN. G) MITCHELLS PLAIN INTERNAL ROUTE LENTEGEUR STATION BUS TERMINUS, LAVENDER ROAD, MERRYDALE ROAD, SNAPDRAGON ROAD, EISLEBEN ROAD, EROS WAY, MITCHELL AVENUE, MORGENSTER ROAD, WESTGATE MALL, MORGENSTER ROAD, DAGBREEK STREET, PARK ROAD, THE CEDARS, WELTEVREDEN, SPINE ROAD, CARAVELLE ROAD, MERRYDALE ROAD, SPINE ROAD, KATDORING STREET 6TH AVENUE 7TH AVENUE, TOWN CENTRE TERMINUS AND RETURN. H) STRANDFONTEIN - BUCK ROAD TERMINUS FROM STRANDFONTEIN (SUBURB OF MITCHELLS PLAIN) VIA STRANDFONTEIN ROAD, FIFTH AVENUE TO BUCK ROAD TERMINUS AND RETURN. I) STRANDFONTEIN - HANOVER PARK TERMINUS FROM STRANDFONTEIN (SUBURB OF MITCHELLS PLAIN) VIA STRANDFONTEIN ROAD, WETTON CIRCLE, LANSDOWNE ROAD TO HANOVER PARK TERMINUS AND RETURN TO STRANDFONTEIN. J) STRANDFONTEIN - MUIZENBERG FROM STRANDFONTEIN (SUBURB OF MITCHELLS PLAIN) VIA BADEN POWELL DRIVE, ROYAL ROAD, BEACH ROAD TO ATLANTIC ROAD TERMINUS, MUIZENBERG AND RETURN VIA THE SAME ROUTE. K) MITCHELLS PLAIN - ATHLONE INDUSTRIA FROM MITCHELLS PLAIN (TOWN CENTRE) VIA WELTEVREDEN ROAD, LANSDOWNE ROAD, VANGUARD DRIVE, NEW TURFHALL ROAD, DAVID STREET, NOLL STREET, ANGELA STREET AND CLAUDE STREET TO ATHLONE INDUSTRIA AND RETURN VIA THE SAME ROUTE. THE FOLLOWING CONDITIONS ARE IMPOSED ON THIS OPERATING LICENCE IN RESPECT OF SCHEDULED BUS SERVICES. THE OPERATING LICENCE IS ISSUED FOR A PERIOD OF FIVE YEARS OR UNTIL THE CURRENT INTERIM CONTRACT IS REPLACED BY A NEGOTIATED CONTRACT (ENTERED INTO BETWEEN THE CITY OF CAPE TOWN AND THE GOLDEN ARROW BUS SERVICES) AS CONTEMPLATED IN SECTION 41 OF THE NATIONAL LAND TRANSPORT ACT (ACT 5 OF 2009), WHICHEVER OCCURS FIRST. WHERE THE INTERIM CONTRACT BETWEEN THE PROVINCIAL GOVERNMENT AND THE OPERATING LICENCE HOLDER (INCLUDING ALL ADDENDUMS TO THIS CONTRACT) IS TERMINATED, THE OPERATING LICENCE WILL BE CANCELLED SUMMARILY. WHERE THE INTERIM CONTRACT IS AMENDED SO AS TO CHANGE THE AUTHORITY CONVEYED BY THE OPERATING LICENCE, OR TO EXTEND THE DURATION OF THE CONTRACT, THE PROVINCIAL REGULATORY ENTITY MUST AMEND THE OPERATING LICENCE ACCORDINGLY. THE SERVICE TO WHICH THE OPERATING LICENCE RELATES MUST BE PROVIDED IN ACCORDANCE WITH THE VEHICLE OPERATOR AGREEMENT ENTERED INTO BETWEEN THE PROVINCIAL GOVERNMENT AND THE OPERATING LICENCE HOLDER. CHARTER SERVICE ********

1.FROM POINTS WITHIN A RADIUS OF 20 KM FROM THE OPERATOR'S PLACE OF BUSINESS AT CHRISTOPHER STARK ROAD, ATLANTIS TO PLACES SITUATED WITHIN AN AREA WITH A RADIUS OF 240 KILOMETRES AND RETURN. 2. FROM POINTS WITHIN A RADIUS OF 67 KM FROM THE OPERATOR'S PLACE OF BUSINESS AT 103 BOFORS CIRCLE, EPPING INDUSTRIA TO PLACES SITUATED WITHIN AN AREA WITH A RADIUS OF 240 KILOMETRES AND RETURN. 3.FROM POINTS WITHIN THE MAGISTERIAL DISTRICTS OF BELLVILLE, CAPE TOWN, SIMONSTOWN, WYNBERG, GOODWOOD, KUILS RIVER AND BRACKENFELL TO PLACES SITUATED WITHIN AN AREA WITH A RADIUS OF 240 KILOMETRES AND RETURN 4.FROM POINTS WITHIN A RADIUS OF 20KM FROM MAMRE TO PLACES SITUATED WITHIN AN AREA WITH A RADIUS OF 240 KILOMETRES AND RETURN. CONVEYANCE BY TENDER OR CONTRACT: CONVEYANCE UNDERTAKEN AS AND WHEN REQUIRED - THE CONVEYANCE BY CONTRACT OR AGREEMENT WITH ANY INDUSTRIAL OR COMMERCIAL CONCERN ON THE FOLLOWING ROUTES: (A) WITHIN THE MAGISTERIAL DISTRICT OF THE CAPE, BELLVILLE, WYNBERG, GOODWOOD, KUILS RIVER AND SIMONSTOWN OF THE EMPLOYEES IN THE EMPLOY OF SUCH CONCERN BETWEEN RESIDENTIAL AREA AND PLACE OF EMPLOYMENT WITHIN THE MAGISTERIAL DISTRICTS OF THE CAPE, BELLVILLE, WYNBERG, GOODWOOD, KUILS RIVER AND SIMONSTOWN ALONG ANY EXISTING BUS ROUTE OPERATED BY THE HOLDER OR ALONG ANY COMBINATION OF SUCH ROUTES WITH A DEVIATION FROM OR TO POINTS SITUATED ON EXISTING BUS ROUTES TO OR FROM POINTS SITUATED WITHIN A RADIUS OF 3 KM FROM SUCH ROUTES AND RETURN. TIMETABLE: AS AND WHEN REQUIRED. SCALE OF CHARGES: AS CONTRACTED (B) PERSONS ATTENDING SOCIAL FUNCTIONS OR OTHER PLACES OF AMUSEMENT OR SIGHTSEEING TOURS TO PLACES OF INTEREST OR ATTENDING PICNICS AND SPORTS. FROM ANY PLACE SITUATED NOT MORE THAN 2KM FROM ANY OTHER PLACE SITUATED NOT MORE THAN 2 KM FROM AN EXISTING AUTHORISED ROUTE OF THE HOLDER. (C) PERSONS ATTENDING HOSPITALS OR CLINICS FOR THE PURPOSE OF RECEIVING MEDICAL TREATMENT OR UNDERGOING MEDICAL EXAMINATIONS FROM ANY PLACE SITUATED NOT MORE THAN 2 KM FROM ANY EXISTING AUTHORISED ROUTE OR THE HOLDER TO HOSPITALS OR CLINICS SITUATED NOT MORE THAN 2KM FROM AN EXISTING AUTHORISED ROUTE OF THE HOLDER AND RETURN. GENERIC CONDITIONS IMPOSED ON THIS OPERATING LICENCE IN TERMS OF SECTION 57(5) OF THE NLTA 5/2009: A).THAT THE SERVICE AUTHORIZED BY THE OPERATING LICENCE IS PROVIDED WITH Α VEHICLE THAT IS AT ALL TIMES COMPLIANT WITH THE CONDITIONS OF THE NATIONAL ROAD TRAFFIC ACT (93 OF 1996) AND THE NATIONAL LAND TRANSPORT ACT (ACT 5 OF 2009). B).THAT THE SERVICE AUTHORIZED BY THE OPERATING LICENCES IS AT ALL TIMES PROVIDED IN A MANNER THAT IS SAFE FOR PASSENGERS AND THAT PASSENGERS ARE AТ ALL TIMES TREATED WITH RESPECT AND DIGNITY. C).THAT THE OPERATING LICENCE ONLY BE USED IN RESPECT OF THE VEHICLE SPECIFIED THEREIN.

D). THE OPERATOR MUST ENSURE THAT THE DRIVER OF THE VEHICLE SPECIFIED IN THE OPERATING LICENCE IS PROPERLY LICENCED AND HOLD THE REQUIRED PROFESSIONAL DRIVING PERMIT (PRDP). E). THAT THE OPERATOR AND HIS OR HER AUTHORISED EMPLOYEES ALWAYS MAINTAIN GOOD RELATIONS WITH THE GOVERNMENT DEPARTMENTS. F). THE OPERATOR OR HIS OR HER AUTHORISED EMPLOYEES MAY NOT THREATEN OR INTIMIDATE ANY PERSON OR FELLOW OPERATORS. G).WHERE THE OPERATOR OR HIS OR HER AUTHORISED EMPLOYEES IS INVOLVED IN VIOLENT CONFRONTATIONS, THE OPERATING LICENCE WILL BE SUMMARILY CANCELLED USING THE PROVISIONS OF SECTION 79 OF THE NLTA. H). THE OPERATOR AND HIS OR HER AUTHORISED EMPLOYEES MAY NOT DISRUPT ANY GOVERNMENT MEETINGS. I).THE VEHICLE SPECIFIED IN THIS OPERATING LICENCE IS REGISTERED IN THE NAME OF THE OPERATING LICENCE HOLDER J).A DUPLICATE ORIGINAL OPERATING LICENCE MARKED "FOR THE FILE" HAS BEEN ISSUED FOR THE SAME VEHICLE. THE SERIAL NUMBER OF THIS FACE VALUE DOCUMENT IS 3440602. THIS DUPLICATE DOCUMENT MUST BE KEPT IN A SAFE PLACE BY THE OPERATOR (NOT IN THE VEHICLE) AND CANNOT BE USED TO PROVIDE ANY FORM OF PUBLIC TRANSPORT SERVICE. K.WHERE THE ORIGINAL OPERATING LICENCE "MARKED FOR THE VEHICLE" IS LOST OR DAMAGED, THE HOLDER MUST IMMEDIATELY APPLY FOR A DUPLICATE OPERATING LICENCE. THE DUPLICATE ORIGINAL OPERATING LICENCE MARKED "FOR THE FILE" MAY HOWEVER BE USED BY THE OPERATOR DURING COURT CASES TO SHOW THAT THE VEHICLE IS LINKED TO A VALID OPERATING LICENCE. L).WHERE THE DUPLICATE ORIGINAL OPERATING LICENCE MARKED "FOR THE FILE" IS USED TO PROVIDE A PUBLIC TRANSPORT SERVICE WITH A VEHICLE NOT SPECIFIED THEREIN (DIFFERENT REGISTRATION, CHASSIS OR ENGINE NUMBER), THE OPERATING LICENCE WILL BE SUMMARILY WITHDRAWN USING THE PROVISIONS OF SECTION 79 OF THE NATIONAL LAND TRANSPORT ACT (ACT NO.5 OF 2009). IN SUCH CASES, THE OPERATOR WILL HAVE TO SURRENDER BOTH ORIGINAL OPERATING LICENCES AS WELL AS DISTINGUISHING MARKS RELATING TO THE SERVICE. OP.8246952. (2) G.A.B.S. (PTY) LTD ID NO 920123407. (3) DISTRICT: GANYESA. POSTAL ADDRESS: P.O. BOX 1795, CAPE TOWN, 8000. (4) NEW APPLICATION. (5) 1 X 91 PASSENGERS. (6) THE CONVEYANCE OF PERSONS ON A PARTICULAR BUS ROUTE. (7) AUTHORITY: BUS ROUTES: * * * * * * * * * * * PASSENGERS AND THEIR PERSONAL EFFECTS, LUGGAGE AND PARCELS WITHIN THE MAGISTERIAL DISTRICTS OF THE CAPE, WYNBERG, BELLVILLE, SIMONSTOWN, GOODWOOD AND KUILSRIVER AND PASSENGERS AND THEIR PERSONAL EFFECTS, LUGGAGE AND PARCELS OVER THE FOLLOWING ROUTES CITY - BLOUBERG - MELKBOSSTRAND - FROM RIEBEECK STREET, ADDERLEY STREET, HEERENGRACHT, HERTZOG BOULEVARD, PIROW STREET, NATIONAL ROAD, MARINE DRIVE, PAARDEN ISLAND ROAD, CARLISLE STREET, NEPTUNE STREET, SERVICE ROAD, SECTION STREET, KOEBERG ROAD TO KILLARNEY, THEN BLOUBERG MAIN ROAD, OTTO DU PLESSIS DRIVE, SIR DAVID BAIRD DRIVE, BLOUBERG, THEN ALONG SIR BAIRD DRIVE, OTTO DU

PLESSIS DRIVE, 11TH AVENUE (MELKBOSSTRAND), MOSTERT STREET, TO TERMINUS ΙN 6TH AVENUE: RETURNING VIA 6TH AVENUE, OTTO DU PLESSIS DRIVE, THEN SAME ROUTE AS FAR AS HEERENGRACHT, HANS STRIJDOM AVENUE, LONG STREET TO RIEBEECK STREET. SCOTTSDENE (KRAAIFONTEIN) - HOCROFT FARM - DURBANVILLE FROM SCOTTSDENE (KRAAIFONTEIN) ALONG THE OLD PAARL ROAD LEFT INTO AND ALONG THE FISANTEKRAAL - AGTER PAARL ROAD THEN LEFT INTO AND ALONG THE MALMESBURY - DURBANVILLE ROAD TO A TERMINAL POINT IN DURBANVILLE. RETURN VIA THE SAME ROUTE. BELLVILLE STATION - KRAAIFONTEIN - SCOTTSDENE AND DE NOVO FROM BLANCKENBERG STREET AND/OR CHARL MALAN STREET ALONG RAILWAY STREET, WILSHAMER STREET, CHARL MALAN STREET, DURBAN STREET, VOORTREKKER ROAD, OLD PAARL ROAD, AS FAR AS DE NOVO - RETURNING VIA OLD PAARL ROAD, VOORTREKKER ROAD, DURBAN STREET, RAILWAY STREET, BLANCKENBERG STREET AND WILSHAMMER STREET TO CHARL MALAN STREET. BELLVILLE STATION - BLACKHEATH - LAYMORE FARM FROM BELLVILLE STATION, VIA SOUTH STREET, BLANCKENBERG STREET, WILSHAMMER STREET, CHARL MALAN STREET, VOORTREKKER ROAD, STRAND ROAD, STATION ROAD ΤO KUILS RIVER STATION, RETURNING TO STRAND ROAD AND CONTINUING AS FAR AS: A. JUNCTION OF WIMBLEDON ROAD, THEN ALONG WIMBLEDON ROAD TO B.M.C. MOTOR COMPANY WORKS, RETURNING VIA SAME ROUTE TO BELLVILLE STATION. B. LAYMORE FARM, RETURNING VIA SAME ROUTE TO BELLVILLE STATION. EERSTE RIVER - KLEINVLEI FROM EERSTE RIVER STATION VIA THE STRAND ROAD THEN ALONG KLEINVLEI STREET AND KEEROM STREET TO A POINT AT THE END OF THE EXISTING KEEROM STREET NEAR ITS INTERSECTION WITH PROTEA AVENUE. RETURN VIA THE SAME ROUTE TO EERSTE RIVER STATION. MOWBRAY - CALTEX REFINERY - POTSDAM FROM MOWBRAY VIA DURBAN ROAD, KLIPFONTEIN ROAD, ATHLONE, KLIPFONTEIN ROAD, VANGUARD DRIVE, GUNNERS CIRCLE, VANGUARD DRIVE AND BOUNDARY ROAD AND MALMESBURY NATIONAL ROAD (N7), TO CALTEX (AFRICA) LIMITED REFINERY AND POTSDAM. KILLARNEY - NUCLEAR POWER STATION AT DUINEFONTEIN FROM THE CAMBRIDGE HOTEL, MILNERTON VIA KOEBERG ROAD TO KILLARNEY THEN VIA BLOUBERG MAIN ROAD, OTTO DU PLESSIS DRIVE, SIR DAVID BAIRD DRIVE, BLOUBERG THEN ALONG SIR DAVID BAIRD DRIVE, OTTO DU PLESSIS DRIVE, 11TH AVENUE (MELKBOSSTRAND) MOSTERT STREET AS FAR AS MELKBOSSTRAND TERMINUS IN 6TH AVENUE THEN ALONG THE DUINEFONTEIN ROAD AS FAR AS THE NUCLEAR POWER STATION AT DUINEFONTEIN. RETURN VIA THE SAME ROUTE. HANOVER PARK - FIRGROVE (DIRECT)

******* FROM FIRGROVE STATION ROAD, INTO VOORTREKKER ROAD PASS FAURE STATION, LEFT INTO THE STELLENBOSCH NATIONAL ROAD, RIGHT INTO OLD STRAND ROAD, LEFT INTO THE KUILS RIVER NATIONAL ROAD, RIGHT INTO THE SWARTKLIP ROAD, OVER THE RAILWAY CROSSING TO CROSSROADS AT PHILIPPI. ALONG LANSDOWNE ROAD INTO HANOVER PARK AVENUE, SURRAN ROAD, STONELANDS ROAD, LONSTON ROAD, TO A TERMINAL POINT IN LANSPORT ROAD, HANOVER PARK TERMINUS. RETURN VIA THE SAME ROUTE. FIRGROVE - HANOVER PARK (VIA COAST ROAD) ***** FROM FIRGROVE STATION VIA OLD STRAND ROAD LEFT INTO AND ALONG STELLENBOSCH ROAD OVER NATIONAL ROAD (N2) BRIDGE INTO THE COASTAL ROAD (BADEN POWELL DRIVE) RIGHT INTO AND ALONG SWARTKLIP ROAD LEFT INTO LANSDOWNE ROAD RIGHT INTO HEIN ROAD LEFT INTO LANSDOWNE ROAD AS FAR AS HANOVER PARK TERMINUS. RETURN VIA THE SAME ROUTE. DASSENBERG - KILLARNEY FROM DASSENBERG - SIDING AND CHATSWORTH ALONG THE LOCAL ROAD TO ITS INTERSECTION WITH CAPE TOWN/MALMESBURY NATIONAL ROAD (N7) ALONG THE NATIONAL ROAD TO ITS INTERSECTION WITHIN THE ROAD LEADING TO POTSDAM. THROUGH POTSDAM TO AN INTERCHANGE POINT AT KILLARNEY. RETURN VIA SAME ROUTE. KILLARNEY - HANOVER PARK ***** FROM KILLARNEY VIA KOEBERG ROAD, PLATTERKLOOF ROAD, MALMESBURY NATIONAL ROAD (N7), VANGUARD DRIVE, HEIN ROAD AND LANSDOWNE ROAD TO HANOVER PARK TERMINUS. RETURN VIA SAME ROUTE. DASSENBERG SIDING - CAPE TOWN VIA NATIONAL ROAD FROM DASSENBERG SIDING VIA CHATSWORTH AND GROENRIVIER ONTO AND ALONG THE NATIONAL ROAD (N7), KOEBERG ROAD, VOORTREKKER ROAD, ALBERT ROAD, RUSSEL STREET, SIR LOWRY ROAD, PIROW STREET OVER PIROW BRIDGE TO TERMINAL POINT ON THE CAPE TOWN GOLDEN ACRE. RETURN VIA THE SAME ROUTE, SUBJECT TO THE CONDITION THAT ON THE FORWARD JOURNEY TO CAPE TOWN NO PASSENGERS BE PICKED UP ALONG THE NATIONAL ROAD (N7) AND ON THE RETURN JOURNEY FROM CAPE TOWN NO PASSENGERS BE SET DOWN ALONG THE NATIONAL ROAD (N7). MALMESBURY ROUTE DESCRIPTION: A) MALMESBURY VIA ABBOTSDALE/KILLARNEY - CAPE TOWN DEPART MALMESBURY TERMINUS IN ZAMIA STREET, LEFT JAKARANDA, LEFT UNKNOWN STREET, LEFT IRIS, RIGHT GARDENIA, RIGHT HANEKOM, LEFT LEEUBEKKIE, LEFT HIVICUS, RIGHT GARDENIA, LEFT FRAISIA, LEFT ACRELAAN, RIGHT JAKARANDA, RIGHT ACACIA, LEFT DISIA, RIGHT ABBOTSDALE ROAD, LEFT N7, RIGHT POTSDAM, KOEBERG ROAD, (VIA KILLARNEY) KOEBERG ROAD, RIGHT VOORTREKKER ROAD, RIGHT AROUND SALT RIVER TRAFFIC CIRCLE INTO ALBERT ROAD, NEWMARKET ROAD, STRAND STREET EXT., LEFT BUITEKANT STREET TO CAPE TOWN, GOLDEN ACRE. B) CAPE TOWN - MALOMESBURY VIA KILLARNEY/ABBOTSDALE DEPART FROM CAPE GOLDEN ACRE, TO BUITEKANT STREET RIGHT STRAND STREET EXT,

NEWMARKET ROAD, ALBERT ROAD, INTO SALT RIVER TRAFFIC CIRCLE ARUND LEFT

VOORTREKKER ROAD, LEFT KOEBERG ROAD (VIA KILLARNEY) KOEBERG ROAD, POTSDAM. LEFT N7 RIGHT ABBOTDALE ROAD, LEFT DISIA, RIGHT ACACIA, LEFT JAKARANDA, LEFT ACRELAAN RIGHT FRAISIA RIGHT GARDENIA LEFT HIVICUS, RIGHT LEEUBEKKIE RIGHT HANEKOM LEFT GARDENIA, LEFT IRIS, RIGHT UNKNOWN STREET, RIGHT JAKARANDA, RIGHT ZAMIA STREET, TO MALMESBURY TERM. C) CAPE TOWN - WESBANK (MALMESBURY) VIA KILLARNEY/ABBOTSDALE DEPART FROM CAPE TOWN TO BUITEKANT STREET RIGHT, RIGHT STRAND STREET EXT., NEWMARKET ROAD, ALBERT ROAD, INTO SALT RIVER TRAFFIC CIRCLE AROUND LEFT VOORTREKKER ROAD, LEFT KOEBERG (VIA KILLARNEY) KOEBERG ROAD, POTSDAM, LEFT N7 RIGHT ABBOTSDALE ROAD, LEFT DISIA, RIGHT ACACIA, LEFT JAKARANDA, LEFT ACRELAAN, RIGHT FRAISIA, RIGHT GARDENIA, LEFT HIVICUS, RIGHT LEEUBEKKIE, RIGHT HANEKOM, LEFT GARDENIA, LEFT IRIS, RIGHT UNKNOWN STREET, RIGHT JAKARANDA, RIGHT ZAMIA STREET, IN VIA MALMESBURY TERM VIA IRIS ROAD, ALPHA. RIGHT MYRTLE ROAD, RIGHT THEN WESTBANK PARKING AREA. D) WESBANK (MALMESBURY) - CAPE TOWN VIA ABBOTSDALE/KILLARNEY DEPART FROM WESBANK PARKING AREA, THEN LEFT MYRTLE ROAD, RIGHT ALPHA, TRTS ROAD VIA MALMESBURY TERMINUS IN ZAMIA STREET, LEFT JAKARANDA, LEFT UNKNOWN STREET, LEFT IRIS, RIGHT GARDENIA, RIGHT HANEKOM, LEFT LEEUBEKKIE, LEFT HIVICUS, RIGHT GARDENIA, LEFT FRAISIA, LEFT ACRELAAN, RIGHT JAKARANDA, RIGHT ACACIA, LEFT DISIA, RIGHT ABBOTSDALE ROAD, LEFT N7, RIGHT POTSDAM, KOEBERG ROAD, (VIA KILLLARNEY) KOEBERG ROAD, RIGHT VOORTREKKER ROAD, RIGHT AROUND SALT RIVER TRAFFIC CIRCLE INTO ALBERT ROAD, NEWMARKET ROAD, STRAND STREET EXT., LEFT BUITEKANT STREET TO CAPE TOWN GOLDEN ACRE. E) MALMESBURY - A.D.E. VIA ABBOTSDALE/KALBASKRAAL/ATLANTIS IND DEPART MALMESBURY TERMINUS IN ZAMIA STREET, LEFT JAKARANDA, LEFT UNKNOWN STREET, LEFT IRIS, RIGHT GARDENIA, RIGHT HANEKOM, LEFT LEEUBEKKIE, LEFT HIVICUS, RIGHT GARDENIA, LEFT FRAISIA, LEFT ACRELAAN, RIGHT JAKARANDA, RIGHT ACACIA, LEFT DISIA, RIGHT ABBOTSDALE ROAD, LEFT N7, LEFT INTO KALBASKRAAL ROAD, THEN RETURN VIA KALBASKRAAL ROAD TOWARDS N7, THEN TURN LEFT ONTO N7, RIGHT KLEIN DASSENBERG DRIVE, RIGHT MELKBOS (ATLANTIS IND), LEFT CHRISTOPHER STARKE, THEN ACROSS CHAREL UYS INTO CHRISTOPHER STARKE, LEFT JOHN VAN NIEKERK, THEN OVER CHAREL UYS INTO JOHAN VAN NIEKERK, THEN RIGHT NEIL HARE, RIGHT CHARLES PIERS, RIGHT VIA WILLIAM GOURLAY TO A.D.E. F) A.D.E. MALMESBURY VIA ATLANTIS IND/KALBASKRAAL/ABBOTSDALE DEPART FROM A.D.E. TO GOURLAY WILLIAM VIA LEFT CHARLES PIERS, LEFT NEIL HARE, THEN LEFT JOHN VAN NIEKERK, INTO CHAREL UYS, THEN OVER JOHAN VAN NIEKERK, CHRISTOPHER STARKE, INTO CHAREL UYS, THEN CHRISTOPHER STARKE, RIGHT (ATLANTIS IND) MELKBOS LEFT KLEIN DASSENBERG DRIVE, LEFT N7 ONTO TURN RIGHT N7 RIGHT TOWARDS KALBASKRAAL ROAD, VIA THEN RETURN RIGHT ABBOTSDALE ROAD, LEFT DISIA, RIGHT ACACIA, LEFT JAKARANDA, LEFT ACRELAAN, RIGHT FRAISIA, RIGHT GARDENIA, LEFT HIVICUS, RIGHT LEEUBEKKIE RIGHT HANEKOM, LEFT GARDENIA, LEFT IRIS, RIGHT UNKNOWN STREET, JAKARANDA, RIGHT ZAMIA STREET, TO MALMESBURY TERM. G) MALMESBURY VIA ABBOTSDALE/KALBASKRAAL/KILLARNEY - CAPE TOWN

DEPART MALMESBURY TERMINUS IN ZAMIA STREET, LEFT JAKARANDA, LEFT UNKNOWN STREET, LEFT IRIS, RIGHT GARDENIA, RIGHT HANEKOM, GARDENIA, RIGHT HANEKOM, LEFT LEEUBEKKIE, LEFT HIVICUS, RIGHT GARDENIA, LEFT FRAISIA, LEFT ACRELAAN, RIGHT JAKARANDA, RIGHT ACACIA, LEFT DISIA, RIGHT ABBOTSDALE ROAD, LEFT Ν7, RIGHT POTSDAM, KOEBERG ROAD, (VIA KILLARNEY) KOEBERG ROAD, RIGHT VOORTREKKER ROAD, RIGHT AROUND SALT RIVER TRAFFIC CIRCLE INTO ALBERT ROAD, NEWMARKET ROAD, STRAND STREET EXT., LEFT BUITEKANT STREET TO CAPE TOWN GOLDEN ACRE. H) CAPE TOWN - MALMESBURY VIA KILLARNEY / KALBASKRAAL / ABBOTSDALE DEPART FROM CAPE TOWN GOLDEN ACRE TO BUITEKANT STREET, RIGHT STRAND STREET, EXT NEWMARKET ROAD, ALBERT ROAD, INTO SALT RIVER TRAFFIC CIRCLE AROUND LEFT VOORTREKKER ROAD, LEFT KOEBERG ROAD, (VIA KILLARNEY) KOEBERG ROAD, POTSDAM LEFT N7 RIGHT ABBOTSDALE ROAD, LEFT DISIA LEFT JARKANDA, RIGHT ACRELAAN, RIGHT FRAISIA, RIGHT GARDENIA LEFT HIVICUS, RIGHT LEEUBEKKIE, RIGHT HANEKOM, LEFT GARDENIA, LEFT IRIS RIGHT UNKNOWN STREET, RIGHT JAKARANDA, RIGHT ZAMIA STREET, TO MALMESBURY TERM. I) MALMESBURY - PHILIDELHIA ***** DEPART MALMESBURY TERMINUS VIA MALMESBURY MAIN ROAD, LEFT OLD MAMRE/DARLING ROAD, LEFT PHILAPDELPHIA ROAD TO PHILADELPHIA TERMINUS. J) PHILADELPHIA - MALMESBURY DEPART FROM RIGHT PHILAPDELPHIA ROAD TO PHILADELPHIA TERMINUS, RIGHT OLD MAMRE/DARLING ROAD, MALMESBURY TERMINUS VIA MALMESBURY MAIN ROAD. K) MALMESBURY - DASSENBERG VIA ABBOTSDALE/KALBASKRAAL DEPART MALMESBURY TERMINUS IN ZAMIA STREET, LEFT JAKARANDA, LEFT UNKNOWN STREET, LEFT IRIS, RIGHT GARDENIA, RIGHT HANEKOM, LEFT LEEUBEKKIE, LEFT HIVICUS, RIGHT GARDENIA, LEFT FRAISIA, LEFT ACRELAAN, RIGHT JAKARANDA, RIGHT ACACIA, LEFT DISIA, RIGHT ABBOTSDALE ROAD, RIGHT N7 LEFT DASSENBERG MAIN ROAD TO DASSENBERG TERMINUS L) DASSENBERG - MALMESBURY ********* DEPART FROM DASSENBERG TERM TO DASSEBERG MAIN ROAD, RIGHT DARLING ROAD/OLD MAMRE INTO MALMESBURY ROAD, VIA MALMESBURY. M) MALMESBURY - DASSENBERG DEPART MALMESBURY TERMINUS VIA MALMESBURY ROAD LEFT INTO OLD MAMRE/DARLING ROAD, LEFT DASSENBERG MAIN ROAD TO DASSENBERG TERMINUS. N) CHATSWORTH VIA DASSENBERG - MALMESBURY DEPART CHATSWORTH TERMINUS IN QUEENS ROAD, LEFT HUDSONSEN ROAD, RIGHT 1ST AVENUE, LEFT MALMESBURY ROAD, RIGHT LINKS, RIGHT MOUNTVIEW ROAD, RIGHT 2ND AVENUE, LEFT ABBOT STREET, RIGHT 5TH AVENUE INTO CHATSWORTH MAIN ROAD, LEFT

DASSENBERG MAIN ROAD, LEFT N7, VIA MALMESBURY ROAD TO MALMESBURY TERMINUS. O) MALMESBURY - CHATSWORTH VIA DASSENBERG ************ DEPART FROM MALMESBURY TERMINUS TO MALMESBURY ROAD VIA N7 RIGHT DASSENBERG MAIN ROAD, RIGHT CHARTWORTH MAIN ROAD, INTO 5TH AVENUE, LEFT ABBOT STREET. RIGHT 2ND AVENUE LEFT MOUNTVIEW ROAD LEFT LINKS, LEFT MALMESBURY ROAD, RIGHT 1ST AVENUE, LEFT HUDSONSEN ROAD, RIGHT QUEENS ROAD, IN CHATWORTH TERM. P) DARLING - MALMESBURY DEPART DARLING TERMINUS IN 17TH AVENUE, LEFT DURBAN ROAD, LEFT CALEDON, RIGHT CHURCH STREET, LEFT INTO OLD MAMRE/DARLING STREET, LEFT MALMESBURY ROAD TO TERMINUS. Q) MALMESBURY - DARLING ******************* DEPART FROM TERMINUS TO MALMESBURY RIGHT DARLING/OLD MAMRE INTO RIGHT CHURCH STREET LEFT CALEDON, RIGHT DURBAN ROAD, RIGHT 17TH AVENUE DARLING TERMINUS. MALMESBURY - CAPE TOWN NOT MORE THAN 15 RESIDENTS OF MALMESBURY AND KALBASKRAAL AND RESIDENTS OF MALMESBURY, ABBOTSDALE, KALBASKRAAL AND VAN SCHOORSDRIF - EMPLOYED OR AT SCHOOL IN CAPE TOWN AND VICINITY - BETWEEN WESBANK, MALMESBURY AND THE STATION DECK, CAPE TOWN VIA - THE SAME ROUTE. ABBOTSDALE - CAPE TOWN FROM MALMESBURY ALONG NATIONAL ROAD, AS FAR AS ROAD LEADING TO ABBOTSDALE, THEN THROUGH ABBOTSDALE AND KALBASKRAAL BACK INTO AND ALONG THE NATIONAL ROAD, TYGERVALLEY ROAD, KOEBERG ROAD, THROUGH MILNERTON AND BROOKLYN INTO MAITLAND THEN VIA VOORTREKKER ROAD, ALBERT ROAD, RUSSEL STREET, SIR LOWRY ROAD AND PIROW STREET, TO TERMINAL POINT ON THE CAPE TOWN STATION DECK. RETURNING VIA THE SAME ROUTE AS FAR AS THE TERMINAL POINT IN ABBOTSDALE, THEN BACK ONTO AND ALONG THE OLD CAPE TOWN/MALMESBURY ROAD INTO MALMESBURY. PHILADELPHIA - CAPE TOWN FROM MALMESBURY ALONG THE OLD MALMESBURY/CAPE TOWN ROAD AS FAR AS THE ROAD LEADING INTO ABBOTSDALE - RETURNING TO MALMESBURY VIA THE SAME ROUTE AND THEN VIA NATIONAL ROAD, THROUGH PHILADELPHIA TO VAN SCHOORSDRIFT, THEN VTA STEELWATER AND KALKFONTEIN, BACK ONTO AND ALONG THE NATIONAL ROAD AND KOEBERG ROAD, THROUGH MILNERTON INTO MAITLAND, THEN VIA VOORTREKKER ROAD, ALBERT ROAD, RUSSEL STREET, SIR LOWRY ROAD AND PIROW STREET TO TERMINAL POINT ON THE CAPE TOWN STATION DECK. RETURNING VIA THE SAME ROUTE AS FAR AS THE TERMINAL POINT IN ABBOTSDALE THEN BACK ONTO AND ALONG THE NATIONAL ROAD INTO MALMESBURY. KALBASKRAAL - CAPE TOWN ****************** FROM MALMESBURY ALONG OLD MALMESBURY/CAPE TOWN ROAD INTO ABBOTSDALE THEN RETURNING TO AND ALONG SAME ROAD THROUGH KALBASKRAAL ONTO AND ALONG THE

NATIONAL ROAD, TIGERVALLEY ROAD AND KOEBERG ROAD, THROUGH MILNERTON INTO

MAITLAND THEN VIA VOORTREKKER ROAD, ALBERT ROAD, RUSSEL STREET, SIR LOWRY ROAD, PIROW STREET TO TERMINAL POINT ON THE CAPE TOWN STATION DECK. RETURNING VIA THE SAME ROUTE. MALMESBURY - CAPE TOWN (NATIONAL ROAD) ***** FROM MALMESBURY ALONG NATIONAL ROAD AND KOEBERG ROAD, THROUGH MILNERTON INTO MAITLAND THEN VIA VOORTREKKER ROAD, ALBERT ROAD, RUSSEL STREET, SIR LOWRY ROAD, PIROW STREET TO TERMINAL POINT ON THE CAPE TOWN STATION DECK. RETURN VIA THE SAME ROUTE. MAMRE - CAPE TOWN (VIA PELLA) -FROM MAMRE VIA MAMRE LOCAL ROAD, DARLING ROAD AND MISSION ROAD TO PELLA, BACK ONTO AND ALONG THE DARLING ROAD AND CAPE TOWN/MALMESBURY NATIONAL ROAD, ALONG NATIONAL ROAD AND KOEBERG ROAD THROUGH POTSDAM, KILLARNEY, MILNERTON AND BROOKLYN ONTO VOORTREKKER ROAD, NEWMARKET STREET, RUSSEL STREET, SIR LOWRY ROAD, PIROW STREET, OVER PIROW BRIDGE TO TERMINAL POINT ON CAPE TOWN STATION DECK. RETURN VIA THE SAME ROUTE. MAMRE - CAPE TOWN VIA PELLA, PAARL/CAPE TOWN AND MALMESBURY/CAPE TOWN NATIONAL ROAD: ** FROM MAMRE VIA LOCAL ROAD, DARLING ROAD AND MISSION ROAD INTO PELLA, THEN VIA DARLING ROAD, MALMESBURY/CAPE TOWN NATIONAL ROAD, PAARL/CAPE TOWN NATIONAL ROAD, KOEBERG ROAD, VOORTREKKER ROAD, ALBERT ROAD, NEWMARKET STREET, RUSSEL STREET, SIR LOWRY ROAD, PIROW STREET OVER PIROW BRIDGE TO CAPE TOWN STATION DECK. RETURN VIA THE SAME ROUTE. MAMRE - CAPE TOWN (VIA MELKBOSSTRAND) FROM MAMRE VIA MAMRE LOCAL ROAD AND DARLING ROAD TO ITS INTERSECTION WITH CAPE TOWN/DARLING ROAD, ALONG MELKBOSSTRAND/DARLING ROAD TO MELKBOSSTRAND, THEN ALONG THE COAST ROAD TO BLOUBERGSTRAND, THEN VIA KILLARNEY, MILNERTON AND BROOKLYN ONTO VOORTREKKER ROAD AT MAITLAND, CONTINUING ALONG VOORTREKKER ROAD, ALBERT ROAD, NEWMARKET STREET, RUSSEL STREET, SIR LOWRY ROAD, PIROW STREET OVER PIROW BRIDGE TO TERMINAL POINT ON THE CAPE TOWN STATION DECK. RETURN VIA THE SAME ROUTE. MAMRE - CAPE TOWN (VIA DASSENBERG, CHATSWORTH AND ADDERLEY ROAD) FROM MAMRE VIA SAXONWORLD, CHATSWORTH AND DASSENBERG ONTO NATIONAL ROAD, THEN VIA PHILADELPHIA, ADDERLEY ROAD, DURBANVILLE, BELLVILLE, VOORTREKKER ROAD, ALBERT ROAD, NEWMARKET STREET, RUSSEL STREET, SIR LOWRY ROAD, PIROW STREET OVER PIROW BRIDGE TO TERMINAL POINT ON THE CAPE TOWN STATION DECK. RETURN VIA THE SAME ROUTE. DARLING - MAMRE - CAPE TOWN (VIA PAARDEN EILAND) FROM TERMINAL POINT AT THE ENTRANCE TO THE TOWNSHIP AT DARLING, THROUGH MAMRE ALONG DARLING ROAD TO ITS JUNCTION WITH THE MALMESBURY/CAPE TOWN NATIONAL ROAD, THEN VIA POTSDAM, KILLARNEY, MILNERTON, KOEBERG ROAD, WYATT STREET (PAARDEN EILAND) SECTION STREET, MARINE DRIVE, TABLE BAY BOULEVARD (WOODSTOCK), LOWER CHURCH STREET, NEW MARKET STREET, RUSSEL STREET, SIR LOWRY ROAD, PIROW STREET, PIROW BRIDGE TO TERMINAL POINT ON CAPE TOWN STATION DECK. RETURN VIA THE SAME ROUTE. NYANGA/GUGULETU TO CALTEX REFINERY/POTSDAM FROM NYANGA TERMINUS VIA GUGULETU AND ROADS NY6 AND NY1 TO KLIPFONTEIN ROAD

THEN VIA: (A) VANGUARD DRIVE (AND LANGA) AND GUNNERS CIRCLE; AND/OR (B) NYANGA WEST ROAD, BOUNDARY ROAD, VANGUARD DRIVE, MALMESBURY NATIONAL ROAD TO CALTEX (AFRICA) LIMITED REFINERY AND POTSDAM AND RETURN VIA THE SAME ROUTE. MFULENI TO KUILS RIVER STATION VIA BLACKHEATH STATION: ROUTE A:- FROM MFULENI TOWNSHIP VIA UNNAMED ACCESS ROAD. FROM TOWNSHIP, UNNAMED ROAD, UNNAMED ROAD, UNNAMED ROAD, UNNAMED ROAD, UNNAMED ROAD, UNNAMED ROAD, MAIN ROAD, CAMPAGNE STREET, FABRIEK STREET, UNNAMED ROAD, SAMMY ROAD, STATION ROAD. RETURN VIA THE SAME ROUTE. ROUTE B - MFULENI TO KUILS RIVER STATION VIA NOOIENSFONTEIN ROAD - FROM MFULENI TOWNSHIPS VIA UNNAMED ROAD. FROM TOWNSHIPS, UNNAMED ROAD, NOOIENSFONTEIN ROAD, RAILWAY BRIDGE, DE KUILERN STREET, MURRAY STREET, UNNAMED ROAD, SAMMY ROAD, STATION ROAD. RETURN VIA THE SAME ROUTE. ROUTE C: - MFULENI - NYANGA AND GUGULETU - FROM MFULENI VIA UNNAMED ROAD, THEN ALONG OLD STRAND - CAPE TOWN ROAD TO ITS JUNCTION WITH NATIONAL ROAD N2 AT SWARTKLIP JUNCTION. THEN VIA NATIONAL ROAD N2 AS FAR AS BORCHARDS QUARRY ROAD. THEN ALONG BORCHARDS QUARRY ROAD, NY108, OWEN DRIVE, MILLERS STREET, ZWELITSHA DRIVE, SITHANDATU AVENUE, TERMINUS STREET, NY78, NY1, NY109 TO TERMINUS AT HEIDEVELD STATION. RETURN JOURNEY VIA THE SAME ROUTE. ROUTE D - MFULENI - FAURE - FROM MFULENI VIA UNNAMED ROAD THEN ALONG OLD CAPE TOWN - STRAND ROAD AS FAR AS FAURE. RETURN VIA THE SAME ROUTE. KHAYELITSHA - SOMERSET WEST ***** FROM KHAYELITSHA BUS TERMINUS VIA KHAYELITSHA, LINK ROAD TO SITE C (SITE SERVICE CAMP), THROUGH SITE C TO SWARTKLIP ROAD, RIGHT ONTO KUILS RIVER FREEWAY, ONTO N2 TOWARDS SOMERSET WEST, LEFT R44, RIGHT MAIN ROAD, RIGHT CHURCH STREET TO SOMERSET WEST BUS TERMINUS. RETURN OVER THE REVERSE OF THE ABOUT ROUTE. ATLANTIS * * * * * * * * A) ATLANTIS - SAXONSEA (INTERNAL) ***** FROM C/O STARKE AND C. UYS VIA C UYS, KERRIA STREET, GARDENIA STREET, OVER CHAREL UYS STREET INTO GARDENIA STREET, GROSVENORE, PALMER, MEERMIN, REYGERSDAL, CHAREL UYS, SAMPSON RIGHT AROUND WESFLEUR, ANNA LANE VIA GROSVENOR TO SAXONSEA TERMINUS AND RETURN. B) ATLANTIS - CNR HEIN AND KLIPFONTEIN ROAD, CAPE TOWN METROPOLITAN AREA ** DEPART SAXONSEA TERMINUS, GROSVENOR, ANNA LANE, BRUTUS, CHAREL UYS, REYGERSDAL, MEERMIN, PALMER AVENUE, GROSVENOR INTO GARDENIA, KERRIA, CHAREL UYS, DASSENBERG DRIVE, WESTCOAST ROAD, BLAAUWBERG (VIA TABLE VIEW SHOPPING CENTRE), KOEBERG ROAD, (VIA KILLARNEY TERMINUS), MONTAGUE DRIVE, BOSMANDAM ROAD, N7, VANGUARD DRIVE, KLIPFONTEIN ROAD, HEINS ROAD, LANSDOWNE ROAD, OTTERY ROAD, LONEDOWN ROAD, STONELANDS ROADS, SURREN ROAD, HANOVER PARK TERMINUS AND RETURN. C) ATLANTIS (WESFLEUR) - MAMRE AND RETURN FROM A.D.E. VIA WILLIAM GOURLAY, CHARLES PIERS, NIEL HARE ROAD, JOHN VAN

NIEKERK STREET, CHAREL UYS DRIVE, CHRISTOPHER STARKE, CHAREL UYS DRIVE, OLD MAMRE/DARLING ROAD, MAMRE MAIN ROAD, AROUND TRAFFIC CIRCLE, ENON ROAD, PARADISE ROAD, SILVERSTREAM ROAD, TO CNR. OLD MAMRE/DARLING ROAD AND RETURN. D) ATLANTIS (WESFLEUR) - MALMESBURY AND RETURN FROM A.D.E. VIA WILLIAM GOURLAY, CHARLES PIERS, NIEL HARE ROAD, JOHN VAN NIEKERK STREET, CHAREL UYS, JOHAN VAN NIEKERK STREET, CHRISTOPHER STARKE, CHAREL UYS, MELKBOS STREET (ATLANTIS INDUSTRIA), KLEIN DASSENBERG DRIVE, N7TOWARDS KALBASKRAAL ROAD, ONTO KALBASKRAAL ROAD, N7, ABBOTSDALE ROAD, DISIA STREET, ACACIA STREET, JAKARANDA STREET, ACRELAAN, FRAISIA STREET, GARDENIA STREET, HIVICUS STREET, LEEUBEKKIE STREET, HANEKOM STREET, GARDENIA STREET, IRIS STREET, JAKARANDA STREET, ZAMIA STRAAT, MALMESBURY TERMINUS AND RETURN. TO AND FROM MITCHELLS PLAIN ************************* A) MITCHELLS PLAIN - NYANGA STATION ********************************* FROM THE TERMINUS IN MITCHELLS PLAIN (TOWN CENTRE), EISLEBEN ROAD OR WELTEVREDEN ROAD, LANSDOWNE ROAD, DUINEFONTEIN ROAD, NYANGA STATION AND RETURN. B) MITCHELLS PLAIN - MANNENBERG TERMINUS MITCHELLS PLAIN TERMINUS (TOWN CENTRE), EISLEBEN ROAD OR WELTEVREDEN ROAD, LANSDOWNE ROAD, VYGEKRAAL STREET, MANENBERG TERMINUS AND RETURN. C) MITCHELLS PLAIN - BLUE WATERS HOLIDAY RESORT FROM TERMINUS IN MITCHELLS PLAIN (TOWN CENTRE), VIA SWARTKLIP ROAD TO THE MUNICIPAL OFFICE IN BLUE WATERS HOLIDAY RESORT AND RETURN. D) MITCHELLS PLAIN - SWARTKLIP INDUSTRIA FROM TERMINUS IN MITCHELLS PLAIN (TOWN CENTRE) VIA MORGENSTER TO THE TERMINUS AT SWARTKLIP INDUSTRIA AREA AND RETURN. E) MITCHELLS PLAIN - CROSSROADS FROM TERMINUS IN MITCHELLS PLAIN (TOWN CENTRE) VIA EISLEBEN ROAD TO TERMINUS IN CROSSROADS AND RETURN. F) MITCHELLS PLAIN TERMINUS - MITCHELLS PLAIN RAILWAY STATION BETWEEN TERMINUS IN MITCHELLS PLAIN (TOWN CENTRE) AND THE RAILWAY STATION IN MITCHELLS PLAIN AND RETURN. G) MITCHELLS PLAIN INTERNAL ROUTE LENTEGEUR STATION BUS TERMINUS, LAVENDER ROAD, MERRYDALE ROAD, SNAPDRAGON ROAD, EISLEBEN ROAD, EROS WAY, MITCHELL AVENUE, MORGENSTER ROAD, WESTGATE MALL, MORGENSTER ROAD, DAGBREEK STREET, PARK ROAD, THE CEDARS, WELTEVREDEN, SPINE ROAD, CARAVELLE ROAD, MERRYDALE ROAD, SPINE ROAD, KATDORING STREET 6TH AVENUE 7TH AVENUE, TOWN CENTRE TERMINUS AND RETURN. H) STRANDFONTEIN - BUCK ROAD TERMINUS FROM STRANDFONTEIN (SUBURB OF MITCHELLS PLAIN) VIA STRANDFONTEIN ROAD,

FIFTH AVENUE TO BUCK ROAD TERMINUS AND RETURN. I) STRANDFONTEIN - HANOVER PARK TERMINUS FROM STRANDFONTEIN (SUBURB OF MITCHELLS PLAIN) VIA STRANDFONTEIN ROAD, WETTON CIRCLE, LANSDOWNE ROAD TO HANOVER PARK TERMINUS AND RETURN TO STRANDFONTEIN. J) STRANDFONTEIN - MUIZENBERG ***** FROM STRANDFONTEIN (SUBURB OF MITCHELLS PLAIN) VIA BADEN POWELL DRIVE, ROYAL ROAD, BEACH ROAD TO ATLANTIC ROAD TERMINUS, MUIZENBERG AND RETURN VIA THE SAME ROUTE. K) MITCHELLS PLAIN - ATHLONE INDUSTRIA FROM MITCHELLS PLAIN (TOWN CENTRE) VIA WELTEVREDEN ROAD, LANSDOWNE ROAD, VANGUARD DRIVE, NEW TURFHALL ROAD, DAVID STREET, NOLL STREET, ANGELA STREET AND CLAUDE STREET TO ATHLONE INDUSTRIA AND RETURN VIA THE SAME ROUTE. THE FOLLOWING CONDITIONS ARE IMPOSED ON THIS OPERATING LICENCE IN RESPECT OF SCHEDULED BUS SERVICES. THE OPERATING LICENCE IS ISSUED FOR A PERIOD OF FIVE YEARS OR UNTIL THE CURRENT INTERIM CONTRACT IS REPLACED BY A NEGOTIATED CONTRACT (ENTERED INTO BETWEEN THE CITY OF CAPE TOWN AND THE GOLDEN ARROW BUS SERVICES) AS CONTEMPLATED IN SECTION 41 OF THE NATIONAL LAND TRANSPORT ACT (ACT 5 OF 2009), WHICHEVER OCCURS FIRST. WHERE THE INTERIM CONTRACT BETWEEN THE PROVINCIAL GOVERNMENT AND THE OPERATING LICENCE HOLDER (INCLUDING ALL ADDENDUMS TO THIS CONTRACT) IS TERMINATED, THE OPERATING LICENCE WILL BE CANCELLED SUMMARILY. WHERE THE INTERIM CONTRACT IS AMENDED SO AS TO CHANGE THE AUTHORITY CONVEYED BY THE OPERATING LICENCE, OR TO EXTEND THE DURATION OF THE CONTRACT, THE PROVINCIAL REGULATORY ENTITY MUST AMEND THE OPERATING LICENCE ACCORDINGLY. THE SERVICE TO WHICH THE OPERATING LICENCE RELATES MUST BE PROVIDED IN ACCORDANCE WITH THE VEHICLE OPERATOR AGREEMENT ENTERED INTO BETWEEN THE PROVINCIAL GOVERNMENT AND THE OPERATING LICENCE HOLDER. CHARTER SERVICE ********* 1.FROM POINTS WITHIN A RADIUS OF 20 KM FROM THE OPERATOR'S PLACE OF BUSINESS AT CHRISTOPHER STARK ROAD, ATLANTIS TO PLACES SITUATED WITHIN AN AREA WITH A RADIUS OF 240 KILOMETRES AND RETURN. 2. FROM POINTS WITHIN A RADIUS OF 67 KM FROM THE OPERATOR'S PLACE OF BUSINESS AT 103 BOFORS CIRCLE, EPPING INDUSTRIA TO PLACES SITUATED WITHIN AN AREA WITH A RADIUS OF 240 KILOMETRES AND RETURN. 3.FROM POINTS WITHIN THE MAGISTERIAL DISTRICTS OF BELLVILLE, CAPE TOWN, SIMONSTOWN, WYNBERG, GOODWOOD, KUILS RIVER AND BRACKENFELL TO PLACES SITUATED WITHIN AN AREA WITH A RADIUS OF 240 KILOMETRES AND RETURN 4. FROM POINTS WITHIN A RADIUS OF 20KM FROM MAMRE TO PLACES SITUATED WITHIN AN AREA WITH A RADIUS OF 240 KILOMETRES AND RETURN. CONVEYANCE BY TENDER OR CONTRACT: CONVEYANCE UNDERTAKEN AS AND WHEN REQUIRED - THE CONVEYANCE BY CONTRACT OR AGREEMENT WITH ANY INDUSTRIAL OR COMMERCIAL CONCERN ON THE FOLLOWING ROUTES:

(A) WITHIN THE MAGISTERIAL DISTRICT OF THE CAPE, BELLVILLE, WYNBERG,

GOODWOOD, KUILS RIVER AND SIMONSTOWN OF THE EMPLOYEES IN THE EMPLOY OF SUCH CONCERN BETWEEN RESIDENTIAL AREA AND PLACE OF EMPLOYMENT WITHIN THE MAGISTERIAL DISTRICTS OF THE CAPE, BELLVILLE, WYNBERG, GOODWOOD, KUILS RIVER AND SIMONSTOWN ALONG ANY EXISTING BUS ROUTE OPERATED BY THE HOLDER OR ALONG ANY COMBINATION OF SUCH ROUTES WITH A DEVIATION FROM OR TO POINTS SITUATED ON EXISTING BUS ROUTES TO OR FROM POINTS SITUATED WITHIN A RADTUS OF 3 KM FROM SUCH ROUTES AND RETURN. TIMETABLE: AS AND WHEN REQUIRED. SCALE OF CHARGES: AS CONTRACTED (B) PERSONS ATTENDING SOCIAL FUNCTIONS OR OTHER PLACES OF AMUSEMENT OR SIGHTSEEING TOURS TO PLACES OF INTEREST OR ATTENDING PICNICS AND SPORTS. FROM ANY PLACE SITUATED NOT MORE THAN 2KM FROM ANY OTHER PLACE SITUATED NOT MORE THAN 2 KM FROM AN EXISTING AUTHORISED ROUTE OF THE HOLDER. (C) PERSONS ATTENDING HOSPITALS OR CLINICS FOR THE PURPOSE OF RECEIVING MEDICAL TREATMENT OR UNDERGOING MEDICAL EXAMINATIONS FROM ANY PLACE SITUATED NOT MORE THAN 2 KM FROM ANY EXISTING AUTHORISED ROUTE OR THE HOLDER TO HOSPITALS OR CLINICS SITUATED NOT MORE THAN 2KM FROM AN EXISTING AUTHORISED ROUTE OF THE HOLDER AND RETURN. GENERIC CONDITIONS IMPOSED ON THIS OPERATING LICENCE IN TERMS OF SECTION 57(5) OF THE NLTA 5/2009: A).THAT THE SERVICE AUTHORIZED BY THE OPERATING LICENCE IS PROVIDED WITH Α VEHICLE THAT IS AT ALL TIMES COMPLIANT WITH THE CONDITIONS OF THE NATIONAL ROAD TRAFFIC ACT (93 OF 1996) AND THE NATIONAL LAND TRANSPORT ACT (ACT 5 OF 2009). B).THAT THE SERVICE AUTHORIZED BY THE OPERATING LICENCES IS AT ALL TIMES PROVIDED IN A MANNER THAT IS SAFE FOR PASSENGERS AND THAT PASSENGERS ARE AT ALL TIMES TREATED WITH RESPECT AND DIGNITY. C).THAT THE OPERATING LICENCE ONLY BE USED IN RESPECT OF THE VEHICLE SPECIFIED THEREIN. D).THE OPERATOR MUST ENSURE THAT THE DRIVER OF THE VEHICLE SPECIFIED IN THE OPERATING LICENCE IS PROPERLY LICENCED AND HOLD THE REQUIRED PROFESSIONAL DRIVING PERMIT (PRDP). E).THAT THE OPERATOR AND HIS OR HER AUTHORISED EMPLOYEES ALWAYS MAINTAIN GOOD RELATIONS WITH THE GOVERNMENT DEPARTMENTS. F). THE OPERATOR OR HIS OR HER AUTHORISED EMPLOYEES MAY NOT THREATEN OR INTIMIDATE ANY PERSON OR FELLOW OPERATORS. G).WHERE THE OPERATOR OR HIS OR HER AUTHORISED EMPLOYEES IS INVOLVED IN VIOLENT CONFRONTATIONS, THE OPERATING LICENCE WILL BE SUMMARILY CANCELLED USING THE PROVISIONS OF SECTION 79 OF THE NLTA. H).THE OPERATOR AND HIS OR HER AUTHORISED EMPLOYEES MAY NOT DISRUPT ANY GOVERNMENT MEETINGS. I). THE VEHICLE SPECIFIED IN THIS OPERATING LICENCE IS REGISTERED IN THE NAME OF THE OPERATING LICENCE HOLDER J).A DUPLICATE ORIGINAL OPERATING LICENCE MARKED "FOR THE FILE" HAS BEEN ISSUED FOR THE SAME VEHICLE. THE SERIAL NUMBER OF THIS FACE VALUE DOCUMENT IS 3440602. THIS DUPLICATE DOCUMENT MUST BE KEPT IN A SAFE PLACE BY THE

OPERATOR (NOT IN THE VEHICLE) AND CANNOT BE USED TO PROVIDE ANY FORM OF PUBLIC TRANSPORT SERVICE. K.WHERE THE ORIGINAL OPERATING LICENCE "MARKED FOR THE VEHICLE" IS LOST OR DAMAGED, THE HOLDER MUST IMMEDIATELY APPLY FOR A DUPLICATE OPERATING LICENCE. THE DUPLICATE ORIGINAL OPERATING LICENCE MARKED "FOR THE FILE" MAY HOWEVER BE USED BY THE OPERATOR DURING COURT CASES TO SHOW THAT THE VEHICLE IS LINKED TO A VALID OPERATING LICENCE. L).WHERE THE DUPLICATE ORIGINAL OPERATING LICENCE MARKED "FOR THE FILE" TS USED TO PROVIDE A PUBLIC TRANSPORT SERVICE WITH A VEHICLE NOT SPECIFIED THEREIN (DIFFERENT REGISTRATION, CHASSIS OR ENGINE NUMBER), THE OPERATING LICENCE WILL BE SUMMARILY WITHDRAWN USING THE PROVISIONS OF SECTION 79 OF THE NATIONAL LAND TRANSPORT ACT (ACT NO.5 OF 2009). IN SUCH CASES, THE OPERATOR WILL HAVE TO SURRENDER BOTH ORIGINAL OPERATING LICENCES AS WELL AS DISTINGUISHING MARKS RELATING TO THE SERVICE. OP.8246953. (2) G.A.B.S. (PTY) LTD ID NO 920123407. (3) DISTRICT: GANYESA. POSTAL ADDRESS: P.O. BOX 1795, CAPE TOWN, 8000. (4) NEW APPLICATION. (5) 1 X 91 PASSENGERS. (6) THE CONVEYANCE OF PERSONS ON A PARTICULAR BUS ROUTE. (7) AUTHORITY: BUS ROUTES: ******** PASSENGERS AND THEIR PERSONAL EFFECTS, LUGGAGE AND PARCELS WITHIN THE MAGISTERIAL DISTRICTS OF THE CAPE, WYNBERG, BELLVILLE, SIMONSTOWN, GOODWOOD AND KUILSRIVER AND PASSENGERS AND THEIR PERSONAL EFFECTS, LUGGAGE AND PARCELS OVER THE FOLLOWING ROUTES CITY - BLOUBERG - MELKBOSSTRAND - FROM RIEBEECK STREET, ADDERLEY STREET, HEERENGRACHT, HERTZOG BOULEVARD, PIROW STREET, NATIONAL ROAD, MARINE DRIVE. PAARDEN ISLAND ROAD, CARLISLE STREET, NEPTUNE STREET, SERVICE ROAD, SECTION STREET, KOEBERG ROAD TO KILLARNEY, THEN BLOUBERG MAIN ROAD, OTTO DU PLESSIS DRIVE, SIR DAVID BAIRD DRIVE, BLOUBERG, THEN ALONG SIR BAIRD DRIVE, OTTO DU PLESSIS DRIVE, 11TH AVENUE (MELKBOSSTRAND), MOSTERT STREET, TO TERMINUS ΙN 6TH AVENUE: RETURNING VIA 6TH AVENUE, OTTO DU PLESSIS DRIVE, THEN SAME ROUTE AS FAR AS HEERENGRACHT, HANS STRIJDOM AVENUE, LONG STREET TO RIEBEECK STREET. SCOTTSDENE (KRAAIFONTEIN) - HOCROFT FARM - DURBANVILLE FROM SCOTTSDENE (KRAAIFONTEIN) ALONG THE OLD PAARL ROAD LEFT INTO AND ALONG THE FISANTEKRAAL - AGTER PAARL ROAD THEN LEFT INTO AND ALONG THE MALMESBURY - DURBANVILLE ROAD TO A TERMINAL POINT IN DURBANVILLE. RETURN VIA THE SAME ROUTE. BELLVILLE STATION - KRAAIFONTEIN - SCOTTSDENE AND DE NOVO FROM BLANCKENBERG STREET AND/OR CHARL MALAN STREET ALONG RAILWAY STREET,

WILSHAMER STREET, CHARL MALAN STREET, DURBAN STREET, VOORTREKKER ROAD, OLD PAARL ROAD, AS FAR AS DE NOVO - RETURNING VIA OLD PAARL ROAD, VOORTREKKER ROAD, DURBAN STREET, RAILWAY STREET, BLANCKENBERG STREET AND WILSHAMMER STREET TO CHARL MALAN STREET. BELLVILLE STATION - BLACKHEATH - LAYMORE FARM ***** FROM BELLVILLE STATION, VIA SOUTH STREET, BLANCKENBERG STREET, WILSHAMMER STREET, CHARL MALAN STREET, VOORTREKKER ROAD, STRAND ROAD, STATION ROAD ΤO KUILS RIVER STATION, RETURNING TO STRAND ROAD AND CONTINUING AS FAR AS: A. JUNCTION OF WIMBLEDON ROAD, THEN ALONG WIMBLEDON ROAD TO B.M.C. MOTOR COMPANY WORKS, RETURNING VIA SAME ROUTE TO BELLVILLE STATION. B. LAYMORE FARM, RETURNING VIA SAME ROUTE TO BELLVILLE STATION. EERSTE RIVER - KLEINVLEI ****** FROM EERSTE RIVER STATION VIA THE STRAND ROAD THEN ALONG KLEINVLEI STREET AND KEEROM STREET TO A POINT AT THE END OF THE EXISTING KEEROM STREET NEAR ITS INTERSECTION WITH PROTEA AVENUE. RETURN VIA THE SAME ROUTE TO EERSTE RIVER STATION. MOWBRAY - CALTEX REFINERY - POTSDAM ***** FROM MOWBRAY VIA DURBAN ROAD, KLIPFONTEIN ROAD, ATHLONE, KLIPFONTEIN ROAD. VANGUARD DRIVE, GUNNERS CIRCLE, VANGUARD DRIVE AND BOUNDARY ROAD AND MALMESBURY NATIONAL ROAD (N7), TO CALTEX (AFRICA) LIMITED REFINERY AND POTSDAM. KILLARNEY - NUCLEAR POWER STATION AT DUINEFONTEIN FROM THE CAMBRIDGE HOTEL, MILNERTON VIA KOEBERG ROAD TO KILLARNEY THEN VIA BLOUBERG MAIN ROAD, OTTO DU PLESSIS DRIVE, SIR DAVID BAIRD DRIVE, BLOUBERG THEN ALONG SIR DAVID BAIRD DRIVE, OTTO DU PLESSIS DRIVE, 11TH AVENUE (MELKBOSSTRAND) MOSTERT STREET AS FAR AS MELKBOSSTRAND TERMINUS IN 6TH AVENUE THEN ALONG THE DUINEFONTEIN ROAD AS FAR AS THE NUCLEAR POWER STATION AT DUINEFONTEIN. RETURN VIA THE SAME ROUTE. HANOVER PARK - FIRGROVE (DIRECT) FROM FIRGROVE STATION ROAD, INTO VOORTREKKER ROAD PASS FAURE STATION, LEFT INTO THE STELLENBOSCH NATIONAL ROAD, RIGHT INTO OLD STRAND ROAD, LEFT INTO THE KUILS RIVER NATIONAL ROAD, RIGHT INTO THE SWARTKLIP ROAD, OVER THE RAILWAY CROSSING TO CROSSROADS AT PHILIPPI. ALONG LANSDOWNE ROAD INTO HANOVER PARK AVENUE, SURRAN ROAD, STONELANDS ROAD, LONSTON ROAD, TO A TERMINAL POINT IN LANSPORT ROAD, HANOVER PARK TERMINUS. RETURN VIA THE SAME ROUTE. FIRGROVE - HANOVER PARK (VIA COAST ROAD) FROM FIRGROVE STATION VIA OLD STRAND ROAD LEFT INTO AND ALONG STELLENBOSCH ROAD OVER NATIONAL ROAD (N2) BRIDGE INTO THE COASTAL ROAD (BADEN POWELL DRIVE) RIGHT INTO AND ALONG SWARTKLIP ROAD LEFT INTO LANSDOWNE ROAD RIGHT INTO HEIN ROAD LEFT INTO LANSDOWNE ROAD AS FAR AS HANOVER PARK TERMINUS. RETURN VIA THE SAME ROUTE.

DASSENBERG - KILLARNEY **************** FROM DASSENBERG - SIDING AND CHATSWORTH ALONG THE LOCAL ROAD TO ITS INTERSECTION WITH CAPE TOWN/MALMESBURY NATIONAL ROAD (N7) ALONG THE NATIONAL ROAD TO ITS INTERSECTION WITHIN THE ROAD LEADING TO POTSDAM. THROUGH POTSDAM TO AN INTERCHANGE POINT AT KILLARNEY. RETURN VIA SAME ROUTE. KILLARNEY - HANOVER PARK FROM KILLARNEY VIA KOEBERG ROAD, PLATTERKLOOF ROAD, MALMESBURY NATIONAL ROAD (N7), VANGUARD DRIVE, HEIN ROAD AND LANSDOWNE ROAD TO HANOVER PARK TERMINUS. RETURN VIA SAME ROUTE. DASSENBERG SIDING - CAPE TOWN VIA NATIONAL ROAD ***** FROM DASSENBERG SIDING VIA CHATSWORTH AND GROENRIVIER ONTO AND ALONG THE NATIONAL ROAD (N7), KOEBERG ROAD, VOORTREKKER ROAD, ALBERT ROAD, RUSSEL STREET, SIR LOWRY ROAD, PIROW STREET OVER PIROW BRIDGE TO TERMINAL POINT ON THE CAPE TOWN GOLDEN ACRE. RETURN VIA THE SAME ROUTE, SUBJECT TO THE CONDITION THAT ON THE FORWARD JOURNEY TO CAPE TOWN NO PASSENGERS BE PICKED UP ALONG THE NATIONAL ROAD (N7) AND ON THE RETURN JOURNEY FROM CAPE TOWN NO PASSENGERS BE SET DOWN ALONG THE NATIONAL ROAD (N7). MALMESBURY ROUTE DESCRIPTION: ***** A) MALMESBURY VIA ABBOTSDALE/KILLARNEY - CAPE TOWN DEPART MALMESBURY TERMINUS IN ZAMIA STREET, LEFT JAKARANDA, LEFT UNKNOWN STREET, LEFT IRIS, RIGHT GARDENIA, RIGHT HANEKOM, LEFT LEEUBEKKIE, LEFT HIVICUS, RIGHT GARDENIA, LEFT FRAISIA, LEFT ACRELAAN, RIGHT JAKARANDA, RIGHT ACACIA, LEFT DISIA, RIGHT ABBOTSDALE ROAD, LEFT N7, RIGHT POTSDAM, KOEBERG ROAD, (VIA KILLARNEY) KOEBERG ROAD, RIGHT VOORTREKKER ROAD, RIGHT AROUND SALT RIVER TRAFFIC CIRCLE INTO ALBERT ROAD, NEWMARKET ROAD, STRAND STREET EXT., LEFT BUITEKANT STREET TO CAPE TOWN, GOLDEN ACRE. B) CAPE TOWN - MALOMESBURY VIA KILLARNEY/ABBOTSDALE DEPART FROM CAPE GOLDEN ACRE, TO BUITEKANT STREET RIGHT STRAND STREET EXT. NEWMARKET ROAD, ALBERT ROAD, INTO SALT RIVER TRAFFIC CIRCLE ARUND LEFT VOORTREKKER ROAD, LEFT KOEBERG ROAD (VIA KILLARNEY) KOEBERG ROAD, POTSDAM, LEFT N7 RIGHT ABBOTDALE ROAD, LEFT DISIA, RIGHT ACACIA, LEFT JAKARANDA, LEFT ACRELAAN RIGHT FRAISIA RIGHT GARDENIA LEFT HIVICUS, RIGHT LEEUBEKKIE RIGHT HANEKOM LEFT GARDENIA, LEFT IRIS, RIGHT UNKNOWN STREET, RIGHT JAKARANDA, RIGHT ZAMIA STREET, TO MALMESBURY TERM. C) CAPE TOWN - WESBANK (MALMESBURY) VIA KILLARNEY/ABBOTSDALE DEPART FROM CAPE TOWN TO BUITEKANT STREET RIGHT, RIGHT STRAND STREET EXT., NEWMARKET ROAD, ALBERT ROAD, INTO SALT RIVER TRAFFIC CIRCLE AROUND LEFT VOORTREKKER ROAD, LEFT KOEBERG (VIA KILLARNEY) KOEBERG ROAD, POTSDAM, LEFT N7 RIGHT ABBOTSDALE ROAD, LEFT DISIA, RIGHT ACACIA, LEFT JAKARANDA, LEFT ACRELAAN, RIGHT FRAISIA, RIGHT GARDENIA, LEFT HIVICUS, RIGHT LEEUBEKKIE, RIGHT HANEKOM, LEFT GARDENIA, LEFT IRIS, RIGHT UNKNOWN STREET, RIGHT JAKARANDA, RIGHT ZAMIA STREET, IN VIA MALMESBURY TERM VIA IRIS ROAD, ALPHA,

RIGHT MYRTLE ROAD, RIGHT THEN WESTBANK PARKING AREA. D) WESBANK (MALMESBURY) - CAPE TOWN VIA ABBOTSDALE/KILLARNEY DEPART FROM WESBANK PARKING AREA, THEN LEFT MYRTLE ROAD, RIGHT ALPHA, TRTS ROAD VIA MALMESBURY TERMINUS IN ZAMIA STREET, LEFT JAKARANDA, LEFT UNKNOWN STREET, LEFT IRIS, RIGHT GARDENIA, RIGHT HANEKOM, LEFT LEEUBEKKIE, LEFT HIVICUS, RIGHT GARDENIA, LEFT FRAISIA, LEFT ACRELAAN, RIGHT JAKARANDA, RIGHT ACACIA, LEFT DISIA, RIGHT ABBOTSDALE ROAD, LEFT N7, RIGHT POTSDAM, KOEBERG ROAD, (VIA KILLLARNEY) KOEBERG ROAD, RIGHT VOORTREKKER ROAD, RIGHT AROUND SALT RIVER TRAFFIC CIRCLE INTO ALBERT ROAD, NEWMARKET ROAD, STRAND STREET EXT., LEFT BUITEKANT STREET TO CAPE TOWN GOLDEN ACRE. E) MALMESBURY - A.D.E. VIA ABBOTSDALE/KALBASKRAAL/ATLANTIS IND DEPART MALMESBURY TERMINUS IN ZAMIA STREET, LEFT JAKARANDA, LEFT UNKNOWN STREET, LEFT IRIS, RIGHT GARDENIA, RIGHT HANEKOM, LEFT LEEUBEKKIE, LEFT HIVICUS, RIGHT GARDENIA, LEFT FRAISIA, LEFT ACRELAAN, RIGHT JAKARANDA, RIGHT ACACIA, LEFT DISIA, RIGHT ABBOTSDALE ROAD, LEFT N7, LEFT INTO KALBASKRAAL ROAD, THEN RETURN VIA KALBASKRAAL ROAD TOWARDS N7, THEN TURN LEFT ONTO N7, RIGHT KLEIN DASSENBERG DRIVE, RIGHT MELKBOS (ATLANTIS IND), LEFT CHRISTOPHER STARKE, THEN ACROSS CHAREL UYS INTO CHRISTOPHER STARKE, LEFT JOHN VAN NIEKERK, THEN OVER CHAREL UYS INTO JOHAN VAN NIEKERK, THEN RIGHT NEIL HARE, RIGHT CHARLES PIERS, RIGHT VIA WILLIAM GOURLAY TO A.D.E. F) A.D.E. MALMESBURY VIA ATLANTIS IND/KALBASKRAAL/ABBOTSDALE DEPART FROM A.D.E. TO GOURLAY WILLIAM VIA LEFT CHARLES PIERS, LEFT NEIL HARE, THEN LEFT JOHN VAN NIEKERK, INTO CHAREL UYS, THEN OVER JOHAN VAN NIEKERK, CHRISTOPHER STARKE, INTO CHAREL UYS, THEN CHRISTOPHER STARKE, RIGHT (ATLANTIS IND) MELKBOS LEFT KLEIN DASSENBERG DRIVE, LEFT N7 ONTO TURN RIGHT N7 RIGHT TOWARDS KALBASKRAAL ROAD, VIA THEN RETURN RIGHT ABBOTSDALE ROAD, LEFT DISIA, RIGHT ACACIA, LEFT JAKARANDA, LEFT ACRELAAN, RIGHT FRAISIA, RIGHT GARDENIA, LEFT HIVICUS, RIGHT LEEUBEKKIE RIGHT HANEKOM, LEFT GARDENIA, LEFT IRIS, RIGHT UNKNOWN STREET, JAKARANDA, RIGHT ZAMIA STREET, TO MALMESBURY TERM. G) MALMESBURY VIA ABBOTSDALE/KALBASKRAAL/KILLARNEY - CAPE TOWN DEPART MALMESBURY TERMINUS IN ZAMIA STREET, LEFT JAKARANDA, LEFT UNKNOWN STREET, LEFT IRIS, RIGHT GARDENIA, RIGHT HANEKOM, GARDENIA, RIGHT HANEKOM, LEFT LEEUBEKKIE, LEFT HIVICUS, RIGHT GARDENIA, LEFT FRAISIA, LEFT ACRELAAN, RIGHT JAKARANDA, RIGHT ACACIA, LEFT DISIA, RIGHT ABBOTSDALE ROAD, LEFT Ν7, RIGHT POTSDAM, KOEBERG ROAD, (VIA KILLARNEY) KOEBERG ROAD, RIGHT VOORTREKKER ROAD, RIGHT AROUND SALT RIVER TRAFFIC CIRCLE INTO ALBERT ROAD, NEWMARKET ROAD, STRAND STREET EXT., LEFT BUITEKANT STREET TO CAPE TOWN GOLDEN ACRE. H) CAPE TOWN - MALMESBURY VIA KILLARNEY / KALBASKRAAL / ABBOTSDALE DEPART FROM CAPE TOWN GOLDEN ACRE TO BUITEKANT STREET, RIGHT STRAND STREET, EXT NEWMARKET ROAD, ALBERT ROAD, INTO SALT RIVER TRAFFIC CIRCLE AROUND LEFT

VOORTREKKER ROAD, LEFT KOEBERG ROAD, (VIA KILLARNEY) KOEBERG ROAD, POTSDAM LEFT N7 RIGHT ABBOTSDALE ROAD, LEFT DISIA LEFT JARKANDA, RIGHT ACRELAAN, RIGHT FRAISIA, RIGHT GARDENIA LEFT HIVICUS, RIGHT LEEUBEKKIE, RIGHT HANEKOM, LEFT GARDENIA, LEFT IRIS RIGHT UNKNOWN STREET, RIGHT JAKARANDA, RIGHT ZAMIA STREET, TO MALMESBURY TERM. I) MALMESBURY - PHILIDELHIA DEPART MALMESBURY TERMINUS VIA MALMESBURY MAIN ROAD, LEFT OLD MAMRE/DARLING ROAD, LEFT PHILAPDELPHIA ROAD TO PHILADELPHIA TERMINUS. J) PHILADELPHIA - MALMESBURY DEPART FROM RIGHT PHILAPDELPHIA ROAD TO PHILADELPHIA TERMINUS, RIGHT OLD MAMRE/DARLING ROAD, MALMESBURY TERMINUS VIA MALMESBURY MAIN ROAD. K) MALMESBURY - DASSENBERG VIA ABBOTSDALE/KALBASKRAAL DEPART MALMESBURY TERMINUS IN ZAMIA STREET, LEFT JAKARANDA, LEFT UNKNOWN STREET, LEFT IRIS, RIGHT GARDENIA, RIGHT HANEKOM, LEFT LEEUBEKKIE, LEFT HIVICUS, RIGHT GARDENIA, LEFT FRAISIA, LEFT ACRELAAN, RIGHT JAKARANDA, RIGHT ACACIA, LEFT DISIA, RIGHT ABBOTSDALE ROAD, RIGHT N7 LEFT DASSENBERG MAIN ROAD TO DASSENBERG TERMINUS L) DASSENBERG - MALMESBURY DEPART FROM DASSENBERG TERM TO DASSEBERG MAIN ROAD, RIGHT DARLING ROAD/OLD MAMRE INTO MALMESBURY ROAD, VIA MALMESBURY. M) MALMESBURY - DASSENBERG ***** DEPART MALMESBURY TERMINUS VIA MALMESBURY ROAD LEFT INTO OLD MAMRE/DARLING ROAD, LEFT DASSENBERG MAIN ROAD TO DASSENBERG TERMINUS. N) CHATSWORTH VIA DASSENBERG - MALMESBURY DEPART CHATSWORTH TERMINUS IN QUEENS ROAD, LEFT HUDSONSEN ROAD, RIGHT 1ST AVENUE, LEFT MALMESBURY ROAD, RIGHT LINKS, RIGHT MOUNTVIEW ROAD, RIGHT 2NDAVENUE, LEFT ABBOT STREET, RIGHT 5TH AVENUE INTO CHATSWORTH MAIN ROAD, LEFT DASSENBERG MAIN ROAD, LEFT N7, VIA MALMESBURY ROAD TO MALMESBURY TERMINUS. O) MALMESBURY - CHATSWORTH VIA DASSENBERG ***** DEPART FROM MALMESBURY TERMINUS TO MALMESBURY ROAD VIA N7 RIGHT DASSENBERG MAIN ROAD, RIGHT CHARTWORTH MAIN ROAD, INTO 5TH AVENUE, LEFT ABBOT STREET, RIGHT 2ND AVENUE LEFT MOUNTVIEW ROAD LEFT LINKS, LEFT MALMESBURY ROAD, RIGHT 1ST AVENUE, LEFT HUDSONSEN ROAD, RIGHT QUEENS ROAD, IN CHATWORTH TERM. P) DARLING - MALMESBURY ****************** DEPART DARLING TERMINUS IN 17TH AVENUE, LEFT DURBAN ROAD, LEFT CALEDON, RIGHT CHURCH STREET, LEFT INTO OLD MAMRE/DARLING STREET, LEFT MALMESBURY ROAD TO TERMINUS. Q) MALMESBURY - DARLING DEPART FROM TERMINUS TO MALMESBURY RIGHT DARLING/OLD MAMRE INTO RIGHT


CHURCH STREET LEFT CALEDON, RIGHT DURBAN ROAD, RIGHT 17TH AVENUE DARLING TERMINUS. MALMESBURY - CAPE TOWN ****** NOT MORE THAN 15 RESIDENTS OF MALMESBURY AND KALBASKRAAL AND RESIDENTS OF MALMESBURY, ABBOTSDALE, KALBASKRAAL AND VAN SCHOORSDRIF - EMPLOYED OR AT SCHOOL IN CAPE TOWN AND VICINITY - BETWEEN WESBANK, MALMESBURY AND THE STATION DECK, CAPE TOWN VIA - THE SAME ROUTE. ABBOTSDALE - CAPE TOWN FROM MALMESBURY ALONG NATIONAL ROAD, AS FAR AS ROAD LEADING TO ABBOTSDALE, THEN THROUGH ABBOTSDALE AND KALBASKRAAL BACK INTO AND ALONG THE NATIONAL ROAD, TYGERVALLEY ROAD, KOEBERG ROAD, THROUGH MILNERTON AND BROOKLYN INTO MAITLAND THEN VIA VOORTREKKER ROAD, ALBERT ROAD, RUSSEL STREET, SIR LOWRY ROAD AND PIROW STREET, TO TERMINAL POINT ON THE CAPE TOWN STATION DECK. RETURNING VIA THE SAME ROUTE AS FAR AS THE TERMINAL POINT IN ABBOTSDALE, THEN BACK ONTO AND ALONG THE OLD CAPE TOWN/MALMESBURY ROAD INTO MALMESBURY. PHILADELPHIA - CAPE TOWN ****************** FROM MALMESBURY ALONG THE OLD MALMESBURY/CAPE TOWN ROAD AS FAR AS THE ROAD LEADING INTO ABBOTSDALE - RETURNING TO MALMESBURY VIA THE SAME ROUTE AND THEN VIA NATIONAL ROAD, THROUGH PHILADELPHIA TO VAN SCHOORSDRIFT, THEN VIA STEELWATER AND KALKFONTEIN, BACK ONTO AND ALONG THE NATIONAL ROAD AND KOEBERG ROAD, THROUGH MILNERTON INTO MAITLAND, THEN VIA VOORTREKKER ROAD, ALBERT ROAD, RUSSEL STREET, SIR LOWRY ROAD AND PIROW STREET TO TERMINAL POINT ON THE CAPE TOWN STATION DECK. RETURNING VIA THE SAME ROUTE AS FAR AS THE TERMINAL POINT IN ABBOTSDALE THEN BACK ONTO AND ALONG THE NATIONAL road INTO MALMESBURY. KALBASKRAAL - CAPE TOWN ***** FROM MALMESBURY ALONG OLD MALMESBURY/CAPE TOWN ROAD INTO ABBOTSDALE THEN RETURNING TO AND ALONG SAME ROAD THROUGH KALBASKRAAL ONTO AND ALONG THE NATIONAL ROAD, TIGERVALLEY ROAD AND KOEBERG ROAD, THROUGH MILNERTON INTO MAITLAND THEN VIA VOORTREKKER ROAD, ALBERT ROAD, RUSSEL STREET, SIR LOWRY ROAD, PIROW STREET TO TERMINAL POINT ON THE CAPE TOWN STATION DECK. RETURNING VIA THE SAME ROUTE. MALMESBURY - CAPE TOWN (NATIONAL ROAD) ************************************ FROM MALMESBURY ALONG NATIONAL ROAD AND KOEBERG ROAD, THROUGH MILNERTON INTO MAITLAND THEN VIA VOORTREKKER ROAD, ALBERT ROAD, RUSSEL STREET, SIR LOWRY ROAD, PIROW STREET TO TERMINAL POINT ON THE CAPE TOWN STATION DECK. RETURN VIA THE SAME ROUTE. MAMRE - CAPE TOWN (VIA PELLA) -FROM MAMRE VIA MAMRE LOCAL ROAD, DARLING ROAD AND MISSION ROAD TO PELLA, BACK ONTO AND ALONG THE DARLING ROAD AND CAPE TOWN/MALMESBURY NATIONAL ROAD, ALONG NATIONAL ROAD AND KOEBERG ROAD THROUGH POTSDAM, KILLARNEY, MILNERTON AND BROOKLYN ONTO VOORTREKKER ROAD, NEWMARKET STREET, RUSSEL STREET, SIR LOWRY ROAD, PIROW STREET, OVER PIROW BRIDGE TO TERMINAL POINT ON CAPE TOWN STATION DECK. RETURN VIA THE SAME ROUTE. MAMRE - CAPE TOWN VIA PELLA, PAARL/CAPE TOWN AND MALMESBURY/CAPE TOWN

NATIONAL ROAD:

** FROM MAMRE VIA LOCAL ROAD, DARLING ROAD AND MISSION ROAD INTO PELLA, THEN VIA DARLING ROAD, MALMESBURY/CAPE TOWN NATIONAL ROAD, PAARL/CAPE TOWN NATIONAL ROAD, KOEBERG ROAD, VOORTREKKER ROAD, ALBERT ROAD, NEWMARKET STREET, RUSSEL STREET, SIR LOWRY ROAD, PIROW STREET OVER PIROW BRIDGE TO CAPE TOWN STATION DECK. RETURN VIA THE SAME ROUTE. MAMRE - CAPE TOWN (VIA MELKBOSSTRAND) ************************************ FROM MAMRE VIA MAMRE LOCAL ROAD AND DARLING ROAD TO ITS INTERSECTION WITH CAPE TOWN/DARLING ROAD, ALONG MELKBOSSTRAND/DARLING ROAD TO MELKBOSSTRAND, THEN ALONG THE COAST ROAD TO BLOUBERGSTRAND, THEN VIA KILLARNEY, MILNERTON AND BROOKLYN ONTO VOORTREKKER ROAD AT MAITLAND, CONTINUING ALONG VOORTREKKER ROAD, ALBERT ROAD, NEWMARKET STREET, RUSSEL STREET, SIR LOWRY ROAD, PIROW STREET OVER PIROW BRIDGE TO TERMINAL POINT ON THE CAPE TOWN STATION DECK. RETURN VIA THE SAME ROUTE. MAMRE - CAPE TOWN (VIA DASSENBERG, CHATSWORTH AND ADDERLEY ROAD) FROM MAMRE VIA SAXONWORLD, CHATSWORTH AND DASSENBERG ONTO NATIONAL ROAD, THEN VIA PHILADELPHIA, ADDERLEY ROAD, DURBANVILLE, BELLVILLE, VOORTREKKER ROAD, ALBERT ROAD, NEWMARKET STREET, RUSSEL STREET, SIR LOWRY ROAD, PIROW STREET OVER PIROW BRIDGE TO TERMINAL POINT ON THE CAPE TOWN STATION DECK. RETURN VIA THE SAME ROUTE. DARLING - MAMRE - CAPE TOWN (VIA PAARDEN EILAND) FROM TERMINAL POINT AT THE ENTRANCE TO THE TOWNSHIP AT DARLING, THROUGH MAMRE ALONG DARLING ROAD TO ITS JUNCTION WITH THE MALMESBURY/CAPE TOWN NATIONAL ROAD, THEN VIA POTSDAM, KILLARNEY, MILNERTON, KOEBERG ROAD, WYATT STREET (PAARDEN EILAND) SECTION STREET, MARINE DRIVE, TABLE BAY BOULEVARD (WOODSTOCK), LOWER CHURCH STREET, NEW MARKET STREET, RUSSEL STREET, SIR LOWRY ROAD, PIROW STREET, PIROW BRIDGE TO TERMINAL POINT ON CAPE TOWN STATION DECK. RETURN VIA THE SAME ROUTE. NYANGA/GUGULETU TO CALTEX REFINERY/POTSDAM FROM NYANGA TERMINUS VIA GUGULETU AND ROADS NY6 AND NY1 TO KLIPFONTEIN ROAD THEN VIA: (A) VANGUARD DRIVE (AND LANGA) AND GUNNERS CIRCLE; AND/OR (B) NYANGA WEST ROAD, BOUNDARY ROAD, VANGUARD DRIVE, MALMESBURY NATIONAL ROAD TO CALTEX (AFRICA) LIMITED REFINERY AND POTSDAM AND RETURN VIA THE SAME ROUTE. MFULENI TO KUILS RIVER STATION VIA BLACKHEATH STATION: ROUTE A:- FROM MFULENI TOWNSHIP VIA UNNAMED ACCESS ROAD. FROM TOWNSHIP, UNNAMED ROAD, UNNAMED ROAD, UNNAMED ROAD, UNNAMED ROAD, UNNAMED ROAD, UNNAMED ROAD, MAIN ROAD, CAMPAGNE STREET, FABRIEK STREET, UNNAMED ROAD, SAMMY ROAD, STATION ROAD. RETURN VIA THE SAME ROUTE. ROUTE B - MFULENI TO KUILS RIVER STATION VIA NOOIENSFONTEIN ROAD - FROM MFULENI TOWNSHIPS VIA UNNAMED ROAD. FROM TOWNSHIPS, UNNAMED ROAD, NOOIENSFONTEIN ROAD, RAILWAY BRIDGE, DE KUILERN STREET, MURRAY STREET, UNNAMED ROAD, SAMMY ROAD, STATION ROAD. RETURN VIA THE SAME ROUTE. ROUTE C: - MFULENI - NYANGA AND GUGULETU - FROM MFULENI VIA UNNAMED ROAD, THEN ALONG OLD STRAND - CAPE TOWN ROAD TO ITS JUNCTION WITH NATIONAL ROAD N2 AT SWARTKLIP JUNCTION. THEN VIA NATIONAL ROAD N2 AS FAR AS BORCHARDS QUARRY ROAD. THEN ALONG BORCHARDS QUARRY ROAD, NY108, OWEN DRIVE, MILLERS

STREET, ZWELITSHA DRIVE, SITHANDATU AVENUE, TERMINUS STREET, NY78, NY1, NY109 TO TERMINUS AT HEIDEVELD STATION. RETURN JOURNEY VIA THE SAME ROUTE. ROUTE D - MFULENI - FAURE - FROM MFULENI VIA UNNAMED ROAD THEN ALONG OLD CAPE TOWN - STRAND ROAD AS FAR AS FAURE. RETURN VIA THE SAME ROUTE. KHAYELITSHA - SOMERSET WEST FROM KHAYELITSHA BUS TERMINUS VIA KHAYELITSHA, LINK ROAD TO SITE C (SITE SERVICE CAMP), THROUGH SITE C TO SWARTKLIP ROAD, RIGHT ONTO KUILS RIVER FREEWAY, ONTO N2 TOWARDS SOMERSET WEST, LEFT R44, RIGHT MAIN ROAD, RIGHT CHURCH STREET TO SOMERSET WEST BUS TERMINUS. RETURN OVER THE REVERSE OF THE ABOUT ROUTE. ATLANTIS ****** A) ATLANTIS - SAXONSEA (INTERNAL) ******************************* FROM C/O STARKE AND C. UYS VIA C UYS, KERRIA STREET, GARDENIA STREET, OVER CHAREL UYS STREET INTO GARDENIA STREET, GROSVENORE, PALMER, MEERMIN, REYGERSDAL, CHAREL UYS, SAMPSON RIGHT AROUND WESFLEUR, ANNA LANE VIA GROSVENOR TO SAXONSEA TERMINUS AND RETURN. B) ATLANTIS - CNR HEIN AND KLIPFONTEIN ROAD, CAPE TOWN METROPOLITAN AREA ** DEPART SAXONSEA TERMINUS, GROSVENOR, ANNA LANE, BRUTUS, CHAREL UYS, REYGERSDAL, MEERMIN, PALMER AVENUE, GROSVENOR INTO GARDENIA, KERRIA, CHAREL UYS, DASSENBERG DRIVE, WESTCOAST ROAD, BLAAUWBERG (VIA TABLE VIEW SHOPPING CENTRE), KOEBERG ROAD, (VIA KILLARNEY TERMINUS), MONTAGUE DRIVE, BOSMANDAM ROAD, N7, VANGUARD DRIVE, KLIPFONTEIN ROAD, HEINS ROAD, LANSDOWNE ROAD, OTTERY ROAD, LONEDOWN ROAD, STONELANDS ROADS, SURREN ROAD, HANOVER PARK TERMINUS AND RETURN. C) ATLANTIS (WESFLEUR) - MAMRE AND RETURN FROM A.D.E. VIA WILLIAM GOURLAY, CHARLES PIERS, NIEL HARE ROAD, JOHN VAN NIEKERK STREET, CHAREL UYS DRIVE, CHRISTOPHER STARKE, CHAREL UYS DRIVE, OLD MAMRE/DARLING ROAD, MAMRE MAIN ROAD, AROUND TRAFFIC CIRCLE, ENON ROAD, PARADISE ROAD, SILVERSTREAM ROAD, TO CNR. OLD MAMRE/DARLING ROAD AND RETURN. D) ATLANTIS (WESFLEUR) - MALMESBURY AND RETURN ***** FROM A.D.E. VIA WILLIAM GOURLAY, CHARLES PIERS, NIEL HARE ROAD, JOHN VAN NIEKERK STREET, CHAREL UYS, JOHAN VAN NIEKERK STREET, CHRISTOPHER STARKE, CHAREL UYS, MELKBOS STREET (ATLANTIS INDUSTRIA), KLEIN DASSENBERG DRIVE, Ν7 TOWARDS KALBASKRAAL ROAD, ONTO KALBASKRAAL ROAD, N7, ABBOTSDALE ROAD, DISTA STREET, ACACIA STREET, JAKARANDA STREET, ACRELAAN, FRAISIA STREET, GARDENIA STREET, HIVICUS STREET, LEEUBEKKIE STREET, HANEKOM STREET, GARDENIA STREET, IRIS STREET, JAKARANDA STREET, ZAMIA STRAAT, MALMESBURY TERMINUS AND RETURN. TO AND FROM MITCHELLS PLAIN

**** A) MITCHELLS PLAIN - NYANGA STATION FROM THE TERMINUS IN MITCHELLS PLAIN (TOWN CENTRE), EISLEBEN ROAD OR WELTEVREDEN ROAD, LANSDOWNE ROAD, DUINEFONTEIN ROAD, NYANGA STATION AND RETURN. B) MITCHELLS PLAIN - MANNENBERG TERMINUS ***** MITCHELLS PLAIN TERMINUS (TOWN CENTRE), EISLEBEN ROAD OR WELTEVREDEN ROAD. LANSDOWNE ROAD, VYGEKRAAL STREET, MANENBERG TERMINUS AND RETURN. C) MITCHELLS PLAIN - BLUE WATERS HOLIDAY RESORT FROM TERMINUS IN MITCHELLS PLAIN (TOWN CENTRE), VIA SWARTKLIP ROAD TO THE MUNICIPAL OFFICE IN BLUE WATERS HOLIDAY RESORT AND RETURN. D) MITCHELLS PLAIN - SWARTKLIP INDUSTRIA FROM TERMINUS IN MITCHELLS PLAIN (TOWN CENTRE) VIA MORGENSTER TO THE TERMINUS AT SWARTKLIP INDUSTRIA AREA AND RETURN. E) MITCHELLS PLAIN - CROSSROADS FROM TERMINUS IN MITCHELLS PLAIN (TOWN CENTRE) VIA EISLEBEN ROAD TO TERMINUS IN CROSSROADS AND RETURN. F) MITCHELLS PLAIN TERMINUS - MITCHELLS PLAIN RAILWAY STATION BETWEEN TERMINUS IN MITCHELLS PLAIN (TOWN CENTRE) AND THE RAILWAY STATION IN MITCHELLS PLAIN AND RETURN. G) MITCHELLS PLAIN INTERNAL ROUTE ****** LENTEGEUR STATION BUS TERMINUS, LAVENDER ROAD, MERRYDALE ROAD, SNAPDRAGON ROAD, EISLEBEN ROAD, EROS WAY, MITCHELL AVENUE, MORGENSTER ROAD, WESTGATE MALL, MORGENSTER ROAD, DAGBREEK STREET, PARK ROAD, THE CEDARS, WELTEVREDEN, SPINE ROAD, CARAVELLE ROAD, MERRYDALE ROAD, SPINE ROAD, KATDORING STREET 6TH AVENUE 7TH AVENUE, TOWN CENTRE TERMINUS AND RETURN. H) STRANDFONTEIN - BUCK ROAD TERMINUS FROM STRANDFONTEIN (SUBURB OF MITCHELLS PLAIN) VIA STRANDFONTEIN ROAD, FIFTH AVENUE TO BUCK ROAD TERMINUS AND RETURN. I) STRANDFONTEIN - HANOVER PARK TERMINUS FROM STRANDFONTEIN (SUBURB OF MITCHELLS PLAIN) VIA STRANDFONTEIN ROAD, WETTON CIRCLE, LANSDOWNE ROAD TO HANOVER PARK TERMINUS AND RETURN TO STRANDFONTEIN. J) STRANDFONTEIN - MUIZENBERG ***** FROM STRANDFONTEIN (SUBURB OF MITCHELLS PLAIN) VIA BADEN POWELL DRIVE, ROYAL ROAD, BEACH ROAD TO ATLANTIC ROAD TERMINUS, MUIZENBERG AND RETURN VTA THE SAME ROUTE. K) MITCHELLS PLAIN - ATHLONE INDUSTRIA ***** FROM MITCHELLS PLAIN (TOWN CENTRE) VIA WELTEVREDEN ROAD, LANSDOWNE ROAD, VANGUARD DRIVE, NEW TURFHALL ROAD, DAVID STREET, NOLL STREET, ANGELA STREET AND CLAUDE STREET TO ATHLONE INDUSTRIA AND RETURN VIA THE SAME ROUTE. THE FOLLOWING CONDITIONS ARE IMPOSED ON THIS OPERATING LICENCE IN RESPECT OF SCHEDULED BUS SERVICES.



THE OPERATING LICENCE IS ISSUED FOR A PERIOD OF FIVE YEARS OR UNTIL THE CURRENT INTERIM CONTRACT IS REPLACED BY A NEGOTIATED CONTRACT (ENTERED INTO BETWEEN THE CITY OF CAPE TOWN AND THE GOLDEN ARROW BUS SERVICES) AS CONTEMPLATED IN SECTION 41 OF THE NATIONAL LAND TRANSPORT ACT (ACT 5 OF 2009), WHICHEVER OCCURS FIRST. WHERE THE INTERIM CONTRACT BETWEEN THE PROVINCIAL GOVERNMENT AND THE OPERATING LICENCE HOLDER (INCLUDING ALL ADDENDUMS TO THIS CONTRACT) IS TERMINATED, THE OPERATING LICENCE WILL BE CANCELLED SUMMARILY. WHERE THE INTERIM CONTRACT IS AMENDED SO AS TO CHANGE THE AUTHORITY CONVEYED BY THE OPERATING LICENCE, OR TO EXTEND THE DURATION OF THE CONTRACT, THE PROVINCIAL REGULATORY ENTITY MUST AMEND THE OPERATING LICENCE ACCORDINGLY. THE SERVICE TO WHICH THE OPERATING LICENCE RELATES MUST BE PROVIDED IN ACCORDANCE WITH THE VEHICLE OPERATOR AGREEMENT ENTERED INTO BETWEEN THE PROVINCIAL GOVERNMENT AND THE OPERATING LICENCE HOLDER. CHARTER SERVICE * * * * * * * * * * * * 1.FROM POINTS WITHIN A RADIUS OF 20 KM FROM THE OPERATOR'S PLACE OF BUSINESS AT CHRISTOPHER STARK ROAD, ATLANTIS TO PLACES SITUATED WITHIN AN AREA WITH A RADIUS OF 240 KILOMETRES AND RETURN. 2. FROM POINTS WITHIN A RADIUS OF 67 KM FROM THE OPERATOR'S PLACE OF BUSINESS AT 103 BOFORS CIRCLE, EPPING INDUSTRIA TO PLACES SITUATED WITHIN AN AREA WITH A RADIUS OF 240 KILOMETRES AND RETURN. 3. FROM POINTS WITHIN THE MAGISTERIAL DISTRICTS OF BELLVILLE, CAPE TOWN, SIMONSTOWN, WYNBERG, GOODWOOD, KUILS RIVER AND BRACKENFELL TO PLACES SITUATED WITHIN AN AREA WITH A RADIUS OF 240 KILOMETRES AND RETURN 4. FROM POINTS WITHIN A RADIUS OF 20KM FROM MAMRE TO PLACES SITUATED WITHIN AN AREA WITH A RADIUS OF 240 KILOMETRES AND RETURN. CONVEYANCE BY TENDER OR CONTRACT: CONVEYANCE UNDERTAKEN AS AND WHEN REQUIRED - THE CONVEYANCE BY CONTRACT OR AGREEMENT WITH ANY INDUSTRIAL OR COMMERCIAL CONCERN ON THE FOLLOWING ROUTES: (A) WITHIN THE MAGISTERIAL DISTRICT OF THE CAPE, BELLVILLE, WYNBERG, GOODWOOD, KUILS RIVER AND SIMONSTOWN OF THE EMPLOYEES IN THE EMPLOY OF SUCH CONCERN BETWEEN RESIDENTIAL AREA AND PLACE OF EMPLOYMENT WITHIN THE MAGISTERIAL DISTRICTS OF THE CAPE, BELLVILLE, WYNBERG, GOODWOOD, KUILS RIVER AND SIMONSTOWN ALONG ANY EXISTING BUS ROUTE OPERATED BY THE HOLDER OR ALONG ANY COMBINATION OF SUCH ROUTES WITH A DEVIATION FROM OR TO POINTS SITUATED ON EXISTING BUS ROUTES TO OR FROM POINTS SITUATED WITHIN A RADIUS OF 3 KM FROM SUCH ROUTES AND RETURN. TIMETABLE: AS AND WHEN REQUIRED. SCALE OF CHARGES: AS CONTRACTED (B) PERSONS ATTENDING SOCIAL FUNCTIONS OR OTHER PLACES OF AMUSEMENT OR SIGHTSEEING TOURS TO PLACES OF INTEREST OR ATTENDING PICNICS AND SPORTS. FROM ANY PLACE SITUATED NOT MORE THAN 2KM FROM ANY OTHER PLACE SITUATED NOT MORE THAN 2 KM FROM AN EXISTING AUTHORISED ROUTE OF THE HOLDER. (C) PERSONS ATTENDING HOSPITALS OR CLINICS FOR THE PURPOSE OF RECEIVING MEDICAL TREATMENT OR UNDERGOING MEDICAL EXAMINATIONS FROM ANY PLACE SITUATED NOT MORE THAN 2 KM FROM ANY EXISTING AUTHORISED ROUTE OR THE

HOLDER TO HOSPITALS OR CLINICS SITUATED NOT MORE THAN 2KM FROM AN EXISTING AUTHORISED ROUTE OF THE HOLDER AND RETURN. GENERIC CONDITIONS IMPOSED ON THIS OPERATING LICENCE IN TERMS OF SECTION 57(5) OF THE NLTA 5/2009: A). THAT THE SERVICE AUTHORIZED BY THE OPERATING LICENCE IS PROVIDED WITH Α VEHICLE THAT IS AT ALL TIMES COMPLIANT WITH THE CONDITIONS OF THE NATIONAL ROAD TRAFFIC ACT (93 OF 1996) AND THE NATIONAL LAND TRANSPORT ACT (ACT 5 OF 2009). B).THAT THE SERVICE AUTHORIZED BY THE OPERATING LICENCES IS AT ALL TIMES PROVIDED IN A MANNER THAT IS SAFE FOR PASSENGERS AND THAT PASSENGERS ARE ΑТ ALL TIMES TREATED WITH RESPECT AND DIGNITY. C).THAT THE OPERATING LICENCE ONLY BE USED IN RESPECT OF THE VEHICLE SPECIFIED THEREIN. D).THE OPERATOR MUST ENSURE THAT THE DRIVER OF THE VEHICLE SPECIFIED IN THE OPERATING LICENCE IS PROPERLY LICENCED AND HOLD THE REQUIRED PROFESSIONAL DRIVING PERMIT (PRDP). E). THAT THE OPERATOR AND HIS OR HER AUTHORISED EMPLOYEES ALWAYS MAINTAIN GOOD RELATIONS WITH THE GOVERNMENT DEPARTMENTS. F). THE OPERATOR OR HIS OR HER AUTHORISED EMPLOYEES MAY NOT THREATEN OR INTIMIDATE ANY PERSON OR FELLOW OPERATORS. G).WHERE THE OPERATOR OR HIS OR HER AUTHORISED EMPLOYEES IS INVOLVED IN VIOLENT CONFRONTATIONS, THE OPERATING LICENCE WILL BE SUMMARILY CANCELLED USING THE PROVISIONS OF SECTION 79 OF THE NLTA. H).THE OPERATOR AND HIS OR HER AUTHORISED EMPLOYEES MAY NOT DISRUPT ANY GOVERNMENT MEETINGS. I).THE VEHICLE SPECIFIED IN THIS OPERATING LICENCE IS REGISTERED IN THE NAME OF THE OPERATING LICENCE HOLDER J).A DUPLICATE ORIGINAL OPERATING LICENCE MARKED "FOR THE FILE" HAS BEEN ISSUED FOR THE SAME VEHICLE. THE SERIAL NUMBER OF THIS FACE VALUE DOCUMENT IS 3440602. THIS DUPLICATE DOCUMENT MUST BE KEPT IN A SAFE PLACE BY THE OPERATOR (NOT IN THE VEHICLE) AND CANNOT BE USED TO PROVIDE ANY FORM OF PUBLIC TRANSPORT SERVICE. K.WHERE THE ORIGINAL OPERATING LICENCE "MARKED FOR THE VEHICLE" IS LOST OR DAMAGED, THE HOLDER MUST IMMEDIATELY APPLY FOR A DUPLICATE OPERATING LICENCE. THE DUPLICATE ORIGINAL OPERATING LICENCE MARKED "FOR THE FILE" MAY HOWEVER BE USED BY THE OPERATOR DURING COURT CASES TO SHOW THAT THE VEHICLE IS LINKED TO A VALID OPERATING LICENCE. L).WHERE THE DUPLICATE ORIGINAL OPERATING LICENCE MARKED "FOR THE FILE" TS USED TO PROVIDE A PUBLIC TRANSPORT SERVICE WITH A VEHICLE NOT SPECIFIED THEREIN (DIFFERENT REGISTRATION, CHASSIS OR ENGINE NUMBER), THE OPERATING LICENCE WILL BE SUMMARILY WITHDRAWN USING THE PROVISIONS OF SECTION 79 OF THE NATIONAL LAND TRANSPORT ACT (ACT NO.5 OF 2009). IN SUCH CASES, THE OPERATOR WILL HAVE TO SURRENDER BOTH ORIGINAL OPERATING LICENCES AS WELL AS DISTINGUISHING MARKS RELATING TO THE SERVICE.

OP.8246954. (2) G.A.B.S. (PTY) LTD ID NO 920123407. (3) DISTRICT: GANYESA. POSTAL ADDRESS: P.O. BOX 1795, CAPE TOWN, 8000. (4) NEW APPLICATION. (5) 1 X 91 PASSENGERS. (6) THE CONVEYANCE OF PERSONS ON A PARTICULAR BUS ROUTE. (7) AUTHORITY: BUS ROUTES: ********* PASSENGERS AND THEIR PERSONAL EFFECTS, LUGGAGE AND PARCELS WITHIN THE MAGISTERIAL DISTRICTS OF THE CAPE, WYNBERG, BELLVILLE, SIMONSTOWN, GOODWOOD AND KUILSRIVER AND PASSENGERS AND THEIR PERSONAL EFFECTS, LUGGAGE AND PARCELS OVER THE FOLLOWING ROUTES CITY - BLOUBERG - MELKBOSSTRAND - FROM RIEBEECK STREET, ADDERLEY STREET, HEERENGRACHT, HERTZOG BOULEVARD, PIROW STREET, NATIONAL ROAD, MARINE DRIVE, PAARDEN ISLAND ROAD, CARLISLE STREET, NEPTUNE STREET, SERVICE ROAD, SECTION STREET, KOEBERG ROAD TO KILLARNEY, THEN BLOUBERG MAIN ROAD, OTTO DU PLESSIS DRIVE, SIR DAVID BAIRD DRIVE, BLOUBERG, THEN ALONG SIR BAIRD DRIVE, OTTO DU PLESSIS DRIVE, 11TH AVENUE (MELKBOSSTRAND), MOSTERT STREET, TO TERMINUS ΤN 6TH AVENUE: RETURNING VIA 6TH AVENUE, OTTO DU PLESSIS DRIVE, THEN SAME ROUTE AS FAR AS HEERENGRACHT, HANS STRIJDOM AVENUE, LONG STREET TO RIEBEECK STREET. SCOTTSDENE (KRAAIFONTEIN) - HOCROFT FARM - DURBANVILLE FROM SCOTTSDENE (KRAAIFONTEIN) ALONG THE OLD PAARL ROAD LEFT INTO AND ALONG THE FISANTEKRAAL - AGTER PAARL ROAD THEN LEFT INTO AND ALONG THE MALMESBURY - DURBANVILLE ROAD TO A TERMINAL POINT IN DURBANVILLE. RETURN VIA THE SAME ROUTE. BELLVILLE STATION - KRAAIFONTEIN - SCOTTSDENE AND DE NOVO FROM BLANCKENBERG STREET AND/OR CHARL MALAN STREET ALONG RAILWAY STREET, WILSHAMER STREET, CHARL MALAN STREET, DURBAN STREET, VOORTREKKER ROAD, OLD PAARL ROAD, AS FAR AS DE NOVO - RETURNING VIA OLD PAARL ROAD, VOORTREKKER ROAD, DURBAN STREET, RAILWAY STREET, BLANCKENBERG STREET AND WILSHAMMER STREET TO CHARL MALAN STREET. BELLVILLE STATION - BLACKHEATH - LAYMORE FARM FROM BELLVILLE STATION, VIA SOUTH STREET, BLANCKENBERG STREET, WILSHAMMER STREET, CHARL MALAN STREET, VOORTREKKER ROAD, STRAND ROAD, STATION ROAD ТО KUILS RIVER STATION, RETURNING TO STRAND ROAD AND CONTINUING AS FAR AS: A. JUNCTION OF WIMBLEDON ROAD, THEN ALONG WIMBLEDON ROAD TO B.M.C. MOTOR COMPANY WORKS, RETURNING VIA SAME ROUTE TO BELLVILLE STATION. B. LAYMORE FARM, RETURNING VIA SAME ROUTE TO BELLVILLE STATION. EERSTE RIVER - KLEINVLEI ***** FROM EERSTE RIVER STATION VIA THE STRAND ROAD THEN ALONG KLEINVLEI STREET AND KEEROM STREET TO A POINT AT THE END OF THE EXISTING KEEROM STREET NEAR ITS INTERSECTION WITH PROTEA AVENUE. RETURN VIA THE SAME ROUTE TO EERSTE RIVER STATION.

MOWBRAY - CALTEX REFINERY - POTSDAM ****** FROM MOWBRAY VIA DURBAN ROAD, KLIPFONTEIN ROAD, ATHLONE, KLIPFONTEIN ROAD. VANGUARD DRIVE, GUNNERS CIRCLE, VANGUARD DRIVE AND BOUNDARY ROAD AND MALMESBURY NATIONAL ROAD (N7), TO CALTEX (AFRICA) LIMITED REFINERY AND POTSDAM. KILLARNEY - NUCLEAR POWER STATION AT DUINEFONTEIN FROM THE CAMBRIDGE HOTEL, MILNERTON VIA KOEBERG ROAD TO KILLARNEY THEN VIA BLOUBERG MAIN ROAD, OTTO DU PLESSIS DRIVE, SIR DAVID BAIRD DRIVE, BLOUBERG THEN ALONG SIR DAVID BAIRD DRIVE, OTTO DU PLESSIS DRIVE, 11TH AVENUE (MELKBOSSTRAND) MOSTERT STREET AS FAR AS MELKBOSSTRAND TERMINUS IN 6TH AVENUE THEN ALONG THE DUINEFONTEIN ROAD AS FAR AS THE NUCLEAR POWER STATION AT DUINEFONTEIN. RETURN VIA THE SAME ROUTE. HANOVER PARK - FIRGROVE (DIRECT) ***** FROM FIRGROVE STATION ROAD, INTO VOORTREKKER ROAD PASS FAURE STATION, LEFT INTO THE STELLENBOSCH NATIONAL ROAD, RIGHT INTO OLD STRAND ROAD, LEFT INTO THE KUILS RIVER NATIONAL ROAD, RIGHT INTO THE SWARTKLIP ROAD, OVER THE RAILWAY CROSSING TO CROSSROADS AT PHILIPPI. ALONG LANSDOWNE ROAD INTO HANOVER PARK AVENUE, SURRAN ROAD, STONELANDS ROAD, LONSTON ROAD, TO A TERMINAL POINT IN LANSPORT ROAD, HANOVER PARK TERMINUS. RETURN VIA THE SAME ROUTE. FIRGROVE - HANOVER PARK (VIA COAST ROAD) FROM FIRGROVE STATION VIA OLD STRAND ROAD LEFT INTO AND ALONG STELLENBOSCH ROAD OVER NATIONAL ROAD (N2) BRIDGE INTO THE COASTAL ROAD (BADEN POWELL DRIVE) RIGHT INTO AND ALONG SWARTKLIP ROAD LEFT INTO LANSDOWNE ROAD RIGHT INTO HEIN ROAD LEFT INTO LANSDOWNE ROAD AS FAR AS HANOVER PARK TERMINUS. RETURN VIA THE SAME ROUTE. DASSENBERG - KILLARNEY FROM DASSENBERG - SIDING AND CHATSWORTH ALONG THE LOCAL ROAD TO ITS INTERSECTION WITH CAPE TOWN/MALMESBURY NATIONAL ROAD (N7) ALONG THE NATIONAL ROAD TO ITS INTERSECTION WITHIN THE ROAD LEADING TO POTSDAM. THROUGH POTSDAM TO AN INTERCHANGE POINT AT KILLARNEY. RETURN VIA SAME ROUTE. KILLARNEY - HANOVER PARK ***** FROM KILLARNEY VIA KOEBERG ROAD, PLATTERKLOOF ROAD, MALMESBURY NATIONAL ROAD (N7), VANGUARD DRIVE, HEIN ROAD AND LANSDOWNE ROAD TO HANOVER PARK TERMINUS. RETURN VIA SAME ROUTE. DASSENBERG SIDING - CAPE TOWN VIA NATIONAL ROAD FROM DASSENBERG SIDING VIA CHATSWORTH AND GROENRIVIER ONTO AND ALONG THE NATIONAL ROAD (N7), KOEBERG ROAD, VOORTREKKER ROAD, ALBERT ROAD, RUSSEL STREET, SIR LOWRY ROAD, PIROW STREET OVER PIROW BRIDGE TO TERMINAL POINT ON THE CAPE TOWN GOLDEN ACRE. RETURN VIA THE SAME ROUTE, SUBJECT TO THE CONDITION THAT ON THE FORWARD JOURNEY TO CAPE TOWN NO PASSENGERS BE PICKED

UP ALONG THE NATIONAL ROAD (N7) AND ON THE RETURN JOURNEY FROM CAPE TOWN NO PASSENGERS BE SET DOWN ALONG THE NATIONAL ROAD (N7). MALMESBURY ROUTE DESCRIPTION: ***** A) MALMESBURY VIA ABBOTSDALE/KILLARNEY - CAPE TOWN DEPART MALMESBURY TERMINUS IN ZAMIA STREET, LEFT JAKARANDA, LEFT UNKNOWN STREET, LEFT IRIS, RIGHT GARDENIA, RIGHT HANEKOM, LEFT LEEUBEKKIE, LEFT HIVICUS, RIGHT GARDENIA, LEFT FRAISIA, LEFT ACRELAAN, RIGHT JAKARANDA, RIGHT ACACIA, LEFT DISIA, RIGHT ABBOTSDALE ROAD, LEFT N7, RIGHT POTSDAM, KOEBERG ROAD, (VIA KILLARNEY) KOEBERG ROAD, RIGHT VOORTREKKER ROAD, RIGHT AROUND SALT RIVER TRAFFIC CIRCLE INTO ALBERT ROAD, NEWMARKET ROAD, STRAND STREET EXT., LEFT BUITEKANT STREET TO CAPE TOWN, GOLDEN ACRE. B) CAPE TOWN - MALOMESBURY VIA KILLARNEY/ABBOTSDALE DEPART FROM CAPE GOLDEN ACRE, TO BUITEKANT STREET RIGHT STRAND STREET EXT. NEWMARKET ROAD, ALBERT ROAD, INTO SALT RIVER TRAFFIC CIRCLE ARUND LEFT VOORTREKKER ROAD, LEFT KOEBERG ROAD (VIA KILLARNEY) KOEBERG ROAD, POTSDAM, LEFT N7 RIGHT ABBOTDALE ROAD, LEFT DISIA, RIGHT ACACIA, LEFT JAKARANDA, LEFT ACRELAAN RIGHT FRAISIA RIGHT GARDENIA LEFT HIVICUS, RIGHT LEEUBEKKIE RIGHT HANEKOM LEFT GARDENIA, LEFT IRIS, RIGHT UNKNOWN STREET, RIGHT JAKARANDA, RIGHT ZAMIA STREET, TO MALMESBURY TERM. C) CAPE TOWN - WESBANK (MALMESBURY) VIA KILLARNEY/ABBOTSDALE DEPART FROM CAPE TOWN TO BUITEKANT STREET RIGHT, RIGHT STRAND STREET EXT., NEWMARKET ROAD, ALBERT ROAD, INTO SALT RIVER TRAFFIC CIRCLE AROUND LEFT VOORTREKKER ROAD, LEFT KOEBERG (VIA KILLARNEY) KOEBERG ROAD, POTSDAM, LEFT N7 RIGHT ABBOTSDALE ROAD, LEFT DISIA, RIGHT ACACIA, LEFT JAKARANDA, LEFT ACRELAAN, RIGHT FRAISIA, RIGHT GARDENIA, LEFT HIVICUS, RIGHT LEEUBEKKIE, RIGHT HANEKOM, LEFT GARDENIA, LEFT IRIS, RIGHT UNKNOWN STREET, RIGHT JAKARANDA, RIGHT ZAMIA STREET, IN VIA MALMESBURY TERM VIA IRIS ROAD, ALPHA, RIGHT MYRTLE ROAD, RIGHT THEN WESTBANK PARKING AREA. D) WESBANK (MALMESBURY) - CAPE TOWN VIA ABBOTSDALE/KILLARNEY DEPART FROM WESBANK PARKING AREA, THEN LEFT MYRTLE ROAD, RIGHT ALPHA, IRIS ROAD VIA MALMESBURY TERMINUS IN ZAMIA STREET, LEFT JAKARANDA, LEFT UNKNOWN STREET, LEFT IRIS, RIGHT GARDENIA, RIGHT HANEKOM, LEFT LEEUBEKKIE, LEFT HIVICUS, RIGHT GARDENIA, LEFT FRAISIA, LEFT ACRELAAN, RIGHT JAKARANDA, RIGHT ACACIA, LEFT DISIA, RIGHT ABBOTSDALE ROAD, LEFT N7, RIGHT POTSDAM, KOEBERG ROAD, (VIA KILLLARNEY) KOEBERG ROAD, RIGHT VOORTREKKER ROAD, RIGHT AROUND SALT RIVER TRAFFIC CIRCLE INTO ALBERT ROAD, NEWMARKET ROAD, STRAND STREET EXT., LEFT BUITEKANT STREET TO CAPE TOWN GOLDEN ACRE. E) MALMESBURY - A.D.E. VIA ABBOTSDALE/KALBASKRAAL/ATLANTIS IND DEPART MALMESBURY TERMINUS IN ZAMIA STREET, LEFT JAKARANDA, LEFT UNKNOWN STREET, LEFT IRIS, RIGHT GARDENIA, RIGHT HANEKOM, LEFT LEEUBEKKIE, LEFT HIVICUS, RIGHT GARDENIA, LEFT FRAISIA, LEFT ACRELAAN, RIGHT JAKARANDA, RIGHT ACACIA, LEFT DISIA, RIGHT ABBOTSDALE ROAD, LEFT N7, LEFT INTO KALBASKRAAL ROAD, THEN RETURN VIA KALBASKRAAL ROAD TOWARDS N7, THEN TURN

LEFT ONTO N7, RIGHT KLEIN DASSENBERG DRIVE, RIGHT MELKBOS (ATLANTIS IND), LEFT CHRISTOPHER STARKE, THEN ACROSS CHAREL UYS INTO CHRISTOPHER STARKE, LEFT JOHN VAN NIEKERK, THEN OVER CHAREL UYS INTO JOHAN VAN NIEKERK, THEN RIGHT NEIL HARE, RIGHT CHARLES PIERS, RIGHT VIA WILLIAM GOURLAY TO A.D.E. F) A.D.E. MALMESBURY VIA ATLANTIS IND/KALBASKRAAL/ABBOTSDALE DEPART FROM A.D.E. TO GOURLAY WILLIAM VIA LEFT CHARLES PIERS, LEFT NEIL HARE, THEN LEFT JOHN VAN NIEKERK, INTO CHAREL UYS, THEN OVER JOHAN VAN NIEKERK, CHRISTOPHER STARKE, INTO CHAREL UYS, THEN CHRISTOPHER STARKE, RIGHT (ATLANTIS IND) MELKBOS LEFT KLEIN DASSENBERG DRIVE, LEFT N7 ONTO TURN RIGHT N7 RIGHT TOWARDS KALBASKRAAL ROAD, VIA THEN RETURN RIGHT ABBOTSDALE ROAD, LEFT DISIA, RIGHT ACACIA, LEFT JAKARANDA, LEFT ACRELAAN, RIGHT FRAISIA, RIGHT GARDENIA, LEFT HIVICUS, RIGHT LEEUBEKKIE RIGHT HANEKOM, LEFT GARDENIA, LEFT IRIS, RIGHT UNKNOWN STREET, JAKARANDA, RIGHT ZAMIA STREET, TO MALMESBURY TERM. G) MALMESBURY VIA ABBOTSDALE/KALBASKRAAL/KILLARNEY - CAPE TOWN DEPART MALMESBURY TERMINUS IN ZAMIA STREET, LEFT JAKARANDA, LEFT UNKNOWN STREET, LEFT IRIS, RIGHT GARDENIA, RIGHT HANEKOM, GARDENIA, RIGHT HANEKOM, LEFT LEEUBEKKIE, LEFT HIVICUS, RIGHT GARDENIA, LEFT FRAISIA, LEFT ACRELAAN, RIGHT JAKARANDA, RIGHT ACACIA, LEFT DISIA, RIGHT ABBOTSDALE ROAD, LEFT Ν7, RIGHT POTSDAM, KOEBERG ROAD, (VIA KILLARNEY) KOEBERG ROAD, RIGHT VOORTREKKER ROAD, RIGHT AROUND SALT RIVER TRAFFIC CIRCLE INTO ALBERT ROAD. NEWMARKET ROAD, STRAND STREET EXT., LEFT BUITEKANT STREET TO CAPE TOWN GOLDEN ACRE. H) CAPE TOWN - MALMESBURY VIA KILLARNEY / KALBASKRAAL / ABBOTSDALE DEPART FROM CAPE TOWN GOLDEN ACRE TO BUITEKANT STREET, RIGHT STRAND STREET, EXT NEWMARKET ROAD, ALBERT ROAD, INTO SALT RIVER TRAFFIC CIRCLE AROUND LEFT VOORTREKKER ROAD, LEFT KOEBERG ROAD, (VIA KILLARNEY) KOEBERG ROAD, POTSDAM LEFT N7 RIGHT ABBOTSDALE ROAD, LEFT DISIA LEFT JARKANDA, RIGHT ACRELAAN, RIGHT FRAISIA, RIGHT GARDENIA LEFT HIVICUS, RIGHT LEEUBEKKIE, RIGHT HANEKOM, LEFT GARDENIA, LEFT IRIS RIGHT UNKNOWN STREET, RIGHT JAKARANDA, RIGHT ZAMIA STREET, TO MALMESBURY TERM. I) MALMESBURY - PHILIDELHIA DEPART MALMESBURY TERMINUS VIA MALMESBURY MAIN ROAD, LEFT OLD MAMRE/DARLING ROAD, LEFT PHILAPDELPHIA ROAD TO PHILADELPHIA TERMINUS. J) PHILADELPHIA - MALMESBURY DEPART FROM RIGHT PHILAPDELPHIA ROAD TO PHILADELPHIA TERMINUS, RIGHT OLD MAMRE/DARLING ROAD, MALMESBURY TERMINUS VIA MALMESBURY MAIN ROAD. K) MALMESBURY - DASSENBERG VIA ABBOTSDALE/KALBASKRAAL DEPART MALMESBURY TERMINUS IN ZAMIA STREET, LEFT JAKARANDA, LEFT UNKNOWN STREET, LEFT IRIS, RIGHT GARDENIA, RIGHT HANEKOM, LEFT LEEUBEKKIE, LEFT HIVICUS, RIGHT GARDENIA, LEFT FRAISIA, LEFT ACRELAAN, RIGHT JAKARANDA, RIGHT ACACIA, LEFT DISIA, RIGHT ABBOTSDALE ROAD, RIGHT N7 LEFT DASSENBERG MAIN ROAD TO DASSENBERG TERMINUS L) DASSENBERG - MALMESBURY ***** DEPART FROM DASSENBERG TERM TO DASSEBERG MAIN ROAD, RIGHT DARLING ROAD/OLD MAMRE INTO MALMESBURY ROAD, VIA MALMESBURY. M) MALMESBURY - DASSENBERG ******************** DEPART MALMESBURY TERMINUS VIA MALMESBURY ROAD LEFT INTO OLD MAMRE / DARLING ROAD, LEFT DASSENBERG MAIN ROAD TO DASSENBERG TERMINUS. N) CHATSWORTH VIA DASSENBERG - MALMESBURY DEPART CHATSWORTH TERMINUS IN QUEENS ROAD, LEFT HUDSONSEN ROAD, RIGHT 1ST AVENUE, LEFT MALMESBURY ROAD, RIGHT LINKS, RIGHT MOUNTVIEW ROAD, RIGHT 2ND AVENUE, LEFT ABBOT STREET, RIGHT 5TH AVENUE INTO CHATSWORTH MAIN ROAD, LEFT DASSENBERG MAIN ROAD, LEFT N7, VIA MALMESBURY ROAD TO MALMESBURY TERMINUS. 0) MALMESBURY - CHATSWORTH VIA DASSENBERG DEPART FROM MALMESBURY TERMINUS TO MALMESBURY ROAD VIA N7 RIGHT DASSENBERG MAIN ROAD, RIGHT CHARTWORTH MAIN ROAD, INTO 5TH AVENUE, LEFT ABBOT STREET, RIGHT 2ND AVENUE LEFT MOUNTVIEW ROAD LEFT LINKS, LEFT MALMESBURY ROAD, RIGHT 1ST AVENUE, LEFT HUDSONSEN ROAD, RIGHT QUEENS ROAD, IN CHATWORTH TERM. P) DARLING - MALMESBURY ***** DEPART DARLING TERMINUS IN 17TH AVENUE, LEFT DURBAN ROAD, LEFT CALEDON, RIGHT CHURCH STREET, LEFT INTO OLD MAMRE/DARLING STREET, LEFT MALMESBURY ROAD TO TERMINUS. Q) MALMESBURY - DARLING DEPART FROM TERMINUS TO MALMESBURY RIGHT DARLING/OLD MAMRE INTO RIGHT CHURCH STREET LEFT CALEDON, RIGHT DURBAN ROAD, RIGHT 17TH AVENUE DARLING TERMINUS. MALMESBURY - CAPE TOWN ***************** NOT MORE THAN 15 RESIDENTS OF MALMESBURY AND KALBASKRAAL AND RESIDENTS OF MALMESBURY, ABBOTSDALE, KALBASKRAAL AND VAN SCHOORSDRIF - EMPLOYED OR AT SCHOOL IN CAPE TOWN AND VICINITY - BETWEEN WESBANK, MALMESBURY AND THE STATION DECK, CAPE TOWN VIA - THE SAME ROUTE. ABBOTSDALE - CAPE TOWN FROM MALMESBURY ALONG NATIONAL ROAD, AS FAR AS ROAD LEADING TO ABBOTSDALE, THEN THROUGH ABBOTSDALE AND KALBASKRAAL BACK INTO AND ALONG THE NATIONAL ROAD, TYGERVALLEY ROAD, KOEBERG ROAD, THROUGH MILNERTON AND BROOKLYN INTO MAITLAND THEN VIA VOORTREKKER ROAD, ALBERT ROAD, RUSSEL STREET, SIR LOWRY ROAD AND PIROW STREET, TO TERMINAL POINT ON THE CAPE TOWN STATION DECK. RETURNING VIA THE SAME ROUTE AS FAR AS THE TERMINAL POINT IN ABBOTSDALE, THEN BACK ONTO AND ALONG THE OLD CAPE TOWN/MALMESBURY ROAD INTO MALMESBURY. PHILADELPHIA - CAPE TOWN

FROM MALMESBURY ALONG THE OLD MALMESBURY/CAPE TOWN ROAD AS FAR AS THE ROAD LEADING INTO ABBOTSDALE - RETURNING TO MALMESBURY VIA THE SAME ROUTE AND THEN VIA NATIONAL ROAD, THROUGH PHILADELPHIA TO VAN SCHOORSDRIFT, THEN VTA STEELWATER AND KALKFONTEIN, BACK ONTO AND ALONG THE NATIONAL ROAD AND KOEBERG ROAD, THROUGH MILNERTON INTO MAITLAND, THEN VIA VOORTREKKER ROAD, ALBERT ROAD, RUSSEL STREET, SIR LOWRY ROAD AND PIROW STREET TO TERMINAL POINT ON THE CAPE TOWN STATION DECK. RETURNING VIA THE SAME ROUTE AS FAR AS THE TERMINAL POINT IN ABBOTSDALE THEN BACK ONTO AND ALONG THE NATIONAL ROAD INTO MALMESBURY. KALBASKRAAL - CAPE TOWN ****** FROM MALMESBURY ALONG OLD MALMESBURY/CAPE TOWN ROAD INTO ABBOTSDALE THEN RETURNING TO AND ALONG SAME ROAD THROUGH KALBASKRAAL ONTO AND ALONG THE NATIONAL ROAD, TIGERVALLEY ROAD AND KOEBERG ROAD, THROUGH MILNERTON INTO MAITLAND THEN VIA VOORTREKKER ROAD, ALBERT ROAD, RUSSEL STREET, SIR LOWRY ROAD, PIROW STREET TO TERMINAL POINT ON THE CAPE TOWN STATION DECK. RETURNING VIA THE SAME ROUTE. MALMESBURY - CAPE TOWN (NATIONAL ROAD) FROM MALMESBURY ALONG NATIONAL ROAD AND KOEBERG ROAD, THROUGH MILNERTON INTO MAITLAND THEN VIA VOORTREKKER ROAD, ALBERT ROAD, RUSSEL STREET, SIR LOWRY ROAD, PIROW STREET TO TERMINAL POINT ON THE CAPE TOWN STATION DECK. RETURN VIA THE SAME ROUTE. MAMRE - CAPE TOWN (VIA PELLA) -FROM MAMRE VIA MAMRE LOCAL ROAD, DARLING ROAD AND MISSION ROAD TO PELLA, BACK ONTO AND ALONG THE DARLING ROAD AND CAPE TOWN/MALMESBURY NATIONAL ROAD, ALONG NATIONAL ROAD AND KOEBERG ROAD THROUGH POTSDAM, KILLARNEY, MILNERTON AND BROOKLYN ONTO VOORTREKKER ROAD, NEWMARKET STREET, RUSSEL STREET, SIR LOWRY ROAD, PIROW STREET, OVER PIROW BRIDGE TO TERMINAL POINT ON CAPE TOWN STATION DECK. RETURN VIA THE SAME ROUTE. MAMRE - CAPE TOWN VIA PELLA, PAARL/CAPE TOWN AND MALMESBURY/CAPE TOWN NATIONAL ROAD: ** FROM MAMRE VIA LOCAL ROAD, DARLING ROAD AND MISSION ROAD INTO PELLA, THEN VIA DARLING ROAD, MALMESBURY/CAPE TOWN NATIONAL ROAD, PAARL/CAPE TOWN NATIONAL ROAD, KOEBERG ROAD, VOORTREKKER ROAD, ALBERT ROAD, NEWMARKET STREET, RUSSEL STREET, SIR LOWRY ROAD, PIROW STREET OVER PIROW BRIDGE TO CAPE TOWN STATION DECK. RETURN VIA THE SAME ROUTE. MAMRE - CAPE TOWN (VIA MELKBOSSTRAND) FROM MAMRE VIA MAMRE LOCAL ROAD AND DARLING ROAD TO ITS INTERSECTION WITH CAPE TOWN/DARLING ROAD, ALONG MELKBOSSTRAND/DARLING ROAD TO MELKBOSSTRAND, THEN ALONG THE COAST ROAD TO BLOUBERGSTRAND, THEN VIA KILLARNEY, MILNERTON AND BROOKLYN ONTO VOORTREKKER ROAD AT MAITLAND, CONTINUING ALONG VOORTREKKER ROAD, ALBERT ROAD, NEWMARKET STREET, RUSSEL STREET, SIR LOWRY ROAD, PIROW STREET OVER PIROW BRIDGE TO TERMINAL POINT ON THE CAPE TOWN STATION DECK. RETURN VIA THE SAME ROUTE. MAMRE - CAPE TOWN (VIA DASSENBERG, CHATSWORTH AND ADDERLEY ROAD) FROM MAMRE VIA SAXONWORLD, CHATSWORTH AND DASSENBERG ONTO NATIONAL ROAD,

THEN VIA PHILADELPHIA, ADDERLEY ROAD, DURBANVILLE, BELLVILLE, VOORTREKKER ROAD, ALBERT ROAD, NEWMARKET STREET, RUSSEL STREET, SIR LOWRY ROAD, PIROW STREET OVER PIROW BRIDGE TO TERMINAL POINT ON THE CAPE TOWN STATION DECK. RETURN VIA THE SAME ROUTE. DARLING - MAMRE - CAPE TOWN (VIA PAARDEN EILAND) FROM TERMINAL POINT AT THE ENTRANCE TO THE TOWNSHIP AT DARLING, THROUGH MAMRE ALONG DARLING ROAD TO ITS JUNCTION WITH THE MALMESBURY/CAPE TOWN NATIONAL ROAD, THEN VIA POTSDAM, KILLARNEY, MILNERTON, KOEBERG ROAD, WYATT STREET (PAARDEN EILAND) SECTION STREET, MARINE DRIVE, TABLE BAY BOULEVARD (WOODSTOCK), LOWER CHURCH STREET, NEW MARKET STREET, RUSSEL STREET, SIR LOWRY ROAD, PIROW STREET, PIROW BRIDGE TO TERMINAL POINT ON CAPE TOWN STATION DECK. RETURN VIA THE SAME ROUTE. NYANGA/GUGULETU TO CALTEX REFINERY/POTSDAM FROM NYANGA TERMINUS VIA GUGULETU AND ROADS NY6 AND NY1 TO KLIPFONTEIN ROAD THEN VIA: (A) VANGUARD DRIVE (AND LANGA) AND GUNNERS CIRCLE; AND/OR (B) NYANGA WEST ROAD, BOUNDARY ROAD, VANGUARD DRIVE, MALMESBURY NATIONAL ROAD TO CALTEX (AFRICA) LIMITED REFINERY AND POTSDAM AND RETURN VIA THE SAME ROUTE. MFULENI TO KUILS RIVER STATION VIA BLACKHEATH STATION: ROUTE A:- FROM MFULENI TOWNSHIP VIA UNNAMED ACCESS ROAD. FROM TOWNSHIP, UNNAMED ROAD, UNNAMED ROAD, UNNAMED ROAD, UNNAMED ROAD, UNNAMED ROAD, UNNAMED ROAD, MAIN ROAD, CAMPAGNE STREET, FABRIEK STREET, UNNAMED ROAD, SAMMY ROAD, STATION ROAD. RETURN VIA THE SAME ROUTE. ROUTE B - MFULENI TO KUILS RIVER STATION VIA NOOIENSFONTEIN ROAD - FROM MFULENI TOWNSHIPS VIA UNNAMED ROAD. FROM TOWNSHIPS, UNNAMED ROAD, NOOIENSFONTEIN ROAD, RAILWAY BRIDGE, DE KUILERN STREET, MURRAY STREET, UNNAMED ROAD, SAMMY ROAD, STATION ROAD. RETURN VIA THE SAME ROUTE. ROUTE C: - MFULENI - NYANGA AND GUGULETU - FROM MFULENI VIA UNNAMED ROAD, THEN ALONG OLD STRAND - CAPE TOWN ROAD TO ITS JUNCTION WITH NATIONAL ROAD N2 AT SWARTKLIP JUNCTION. THEN VIA NATIONAL ROAD N2 AS FAR AS BORCHARDS QUARRY ROAD. THEN ALONG BORCHARDS QUARRY ROAD, NY108, OWEN DRIVE, MILLERS STREET, ZWELITSHA DRIVE, SITHANDATU AVENUE, TERMINUS STREET, NY78, NY1, NY109 TO TERMINUS AT HEIDEVELD STATION. RETURN JOURNEY VIA THE SAME ROUTE. ROUTE D - MFULENI - FAURE - FROM MFULENI VIA UNNAMED ROAD THEN ALONG OLD CAPE TOWN - STRAND ROAD AS FAR AS FAURE. RETURN VIA THE SAME ROUTE. KHAYELITSHA - SOMERSET WEST FROM KHAYELITSHA BUS TERMINUS VIA KHAYELITSHA, LINK ROAD TO SITE C (SITE SERVICE CAMP), THROUGH SITE C TO SWARTKLIP ROAD, RIGHT ONTO KUILS RIVER FREEWAY, ONTO N2 TOWARDS SOMERSET WEST, LEFT R44, RIGHT MAIN ROAD, RIGHT CHURCH STREET TO SOMERSET WEST BUS TERMINUS. RETURN OVER THE REVERSE OF THE ABOUT ROUTE. ATLANTIS ****** A) ATLANTIS - SAXONSEA (INTERNAL) ******************************** FROM C/O STARKE AND C. UYS VIA C UYS, KERRIA STREET, GARDENIA STREET, OVER CHAREL UYS STREET INTO GARDENIA STREET, GROSVENORE, PALMER, MEERMIN, REYGERSDAL, CHAREL UYS, SAMPSON RIGHT AROUND WESFLEUR, ANNA LANE VIA

GROSVENOR TO SAXONSEA TERMINUS AND RETURN. B) ATLANTIS - CNR HEIN AND KLIPFONTEIN ROAD, CAPE TOWN METROPOLITAN AREA ** DEPART SAXONSEA TERMINUS, GROSVENOR, ANNA LANE, BRUTUS, CHAREL UYS, REYGERSDAL, MEERMIN, PALMER AVENUE, GROSVENOR INTO GARDENIA, KERRIA, CHAREL UYS, DASSENBERG DRIVE, WESTCOAST ROAD, BLAAUWBERG (VIA TABLE VIEW SHOPPING CENTRE), KOEBERG ROAD, (VIA KILLARNEY TERMINUS), MONTAGUE DRIVE, BOSMANDAM ROAD, N7, VANGUARD DRIVE, KLIPFONTEIN ROAD, HEINS ROAD, LANSDOWNE ROAD, OTTERY ROAD, LONEDOWN ROAD, STONELANDS ROADS, SURREN ROAD, HANOVER PARK TERMINUS AND RETURN. C) ATLANTIS (WESFLEUR) - MAMRE AND RETURN ***** FROM A.D.E. VIA WILLIAM GOURLAY, CHARLES PIERS, NIEL HARE ROAD, JOHN VAN NIEKERK STREET, CHAREL UYS DRIVE, CHRISTOPHER STARKE, CHAREL UYS DRIVE, OLD MAMRE/DARLING ROAD, MAMRE MAIN ROAD, AROUND TRAFFIC CIRCLE, ENON ROAD, PARADISE ROAD, SILVERSTREAM ROAD, TO CNR. OLD MAMRE/DARLING ROAD AND RETURN. D) ATLANTIS (WESFLEUR) - MALMESBURY AND RETURN FROM A.D.E. VIA WILLIAM GOURLAY, CHARLES PIERS, NIEL HARE ROAD, JOHN VAN NIEKERK STREET, CHAREL UYS, JOHAN VAN NIEKERK STREET, CHRISTOPHER STARKE, CHAREL UYS, MELKBOS STREET (ATLANTIS INDUSTRIA), KLEIN DASSENBERG DRIVE, N7TOWARDS KALBASKRAAL ROAD, ONTO KALBASKRAAL ROAD, N7, ABBOTSDALE ROAD, DISIA STREET, ACACIA STREET, JAKARANDA STREET, ACRELAAN, FRAISIA STREET, GARDENIA STREET, HIVICUS STREET, LEEUBEKKIE STREET, HANEKOM STREET, GARDENIA STREET. IRIS STREET, JAKARANDA STREET, ZAMIA STRAAT, MALMESBURY TERMINUS AND RETURN. TO AND FROM MITCHELLS PLAIN A) MITCHELLS PLAIN - NYANGA STATION FROM THE TERMINUS IN MITCHELLS PLAIN (TOWN CENTRE), EISLEBEN ROAD OR WELTEVREDEN ROAD, LANSDOWNE ROAD, DUINEFONTEIN ROAD, NYANGA STATION AND RETURN. B) MITCHELLS PLAIN - MANNENBERG TERMINUS ***** MITCHELLS PLAIN TERMINUS (TOWN CENTRE), EISLEBEN ROAD OR WELTEVREDEN ROAD, LANSDOWNE ROAD, VYGEKRAAL STREET, MANENBERG TERMINUS AND RETURN. C) MITCHELLS PLAIN - BLUE WATERS HOLIDAY RESORT FROM TERMINUS IN MITCHELLS PLAIN (TOWN CENTRE), VIA SWARTKLIP ROAD TO THE MUNICIPAL OFFICE IN BLUE WATERS HOLIDAY RESORT AND RETURN. D) MITCHELLS PLAIN - SWARTKLIP INDUSTRIA FROM TERMINUS IN MITCHELLS PLAIN (TOWN CENTRE) VIA MORGENSTER TO THE TERMINUS AT SWARTKLIP INDUSTRIA AREA AND RETURN. E) MITCHELLS PLAIN - CROSSROADS *****

FROM TERMINUS IN MITCHELLS PLAIN (TOWN CENTRE) VIA EISLEBEN ROAD TO TERMINUS IN CROSSROADS AND RETURN. F) MITCHELLS PLAIN TERMINUS - MITCHELLS PLAIN RAILWAY STATION BETWEEN TERMINUS IN MITCHELLS PLAIN (TOWN CENTRE) AND THE RAILWAY STATION IN MITCHELLS PLAIN AND RETURN. G) MITCHELLS PLAIN INTERNAL ROUTE LENTEGEUR STATION BUS TERMINUS, LAVENDER ROAD, MERRYDALE ROAD, SNAPDRAGON ROAD, EISLEBEN ROAD, EROS WAY, MITCHELL AVENUE, MORGENSTER ROAD, WESTGATE MALL, MORGENSTER ROAD, DAGBREEK STREET, PARK ROAD, THE CEDARS, WELTEVREDEN, SPINE ROAD, CARAVELLE ROAD, MERRYDALE ROAD, SPINE ROAD, KATDORING STREET 6TH AVENUE 7TH AVENUE, TOWN CENTRE TERMINUS AND RETURN. H) STRANDFONTEIN - BUCK ROAD TERMINUS FROM STRANDFONTEIN (SUBURB OF MITCHELLS PLAIN) VIA STRANDFONTEIN ROAD, FIFTH AVENUE TO BUCK ROAD TERMINUS AND RETURN. I) STRANDFONTEIN - HANOVER PARK TERMINUS FROM STRANDFONTEIN (SUBURB OF MITCHELLS PLAIN) VIA STRANDFONTEIN ROAD, WETTON CIRCLE, LANSDOWNE ROAD TO HANOVER PARK TERMINUS AND RETURN TO STRANDFONTEIN. J) STRANDFONTEIN - MUIZENBERG FROM STRANDFONTEIN (SUBURB OF MITCHELLS PLAIN) VIA BADEN POWELL DRIVE, ROYAL ROAD, BEACH ROAD TO ATLANTIC ROAD TERMINUS, MUIZENBERG AND RETURN VIA THE SAME ROUTE. K) MITCHELLS PLAIN - ATHLONE INDUSTRIA FROM MITCHELLS PLAIN (TOWN CENTRE) VIA WELTEVREDEN ROAD, LANSDOWNE ROAD, VANGUARD DRIVE, NEW TURFHALL ROAD, DAVID STREET, NOLL STREET, ANGELA STREET AND CLAUDE STREET TO ATHLONE INDUSTRIA AND RETURN VIA THE SAME ROUTE. THE FOLLOWING CONDITIONS ARE IMPOSED ON THIS OPERATING LICENCE IN RESPECT OF SCHEDULED BUS SERVICES. THE OPERATING LICENCE IS ISSUED FOR A PERIOD OF FIVE YEARS OR UNTIL THE CURRENT INTERIM CONTRACT IS REPLACED BY A NEGOTIATED CONTRACT (ENTERED INTO BETWEEN THE CITY OF CAPE TOWN AND THE GOLDEN ARROW BUS SERVICES) AS CONTEMPLATED IN SECTION 41 OF THE NATIONAL LAND TRANSPORT ACT (ACT 5 OF 2009), WHICHEVER OCCURS FIRST. WHERE THE INTERIM CONTRACT BETWEEN THE PROVINCIAL GOVERNMENT AND THE OPERATING LICENCE HOLDER (INCLUDING ALL ADDENDUMS TO THIS CONTRACT) IS TERMINATED, THE OPERATING LICENCE WILL BE CANCELLED SUMMARILY. WHERE THE INTERIM CONTRACT IS AMENDED SO AS TO CHANGE THE AUTHORITY CONVEYED BY THE OPERATING LICENCE, OR TO EXTEND THE DURATION OF THE CONTRACT, THE PROVINCIAL REGULATORY ENTITY MUST AMEND THE OPERATING LICENCE ACCORDINGLY. THE SERVICE TO WHICH THE OPERATING LICENCE RELATES MUST BE PROVIDED IN ACCORDANCE WITH THE VEHICLE OPERATOR AGREEMENT ENTERED INTO BETWEEN THE PROVINCIAL GOVERNMENT AND THE OPERATING LICENCE HOLDER. CHARTER SERVICE ********** 1.FROM POINTS WITHIN A RADIUS OF 20 KM FROM THE OPERATOR'S PLACE OF BUSINESS AT CHRISTOPHER STARK ROAD, ATLANTIS TO PLACES SITUATED WITHIN AN

AREA WITH A RADIUS OF 240 KILOMETRES AND RETURN. 2.FROM POINTS WITHIN A RADIUS OF 67 KM FROM THE OPERATOR'S PLACE OF BUSINESS AT 103 BOFORS CIRCLE, EPPING INDUSTRIA TO PLACES SITUATED WITHIN AN AREA WITH A RADIUS OF 240 KILOMETRES AND RETURN. 3. FROM POINTS WITHIN THE MAGISTERIAL DISTRICTS OF BELLVILLE, CAPE TOWN, SIMONSTOWN, WYNBERG, GOODWOOD, KUILS RIVER AND BRACKENFELL TO PLACES SITUATED WITHIN AN AREA WITH A RADIUS OF 240 KILOMETRES AND RETURN 4. FROM POINTS WITHIN A RADIUS OF 20KM FROM MAMRE TO PLACES SITUATED WITHIN AN AREA WITH A RADIUS OF 240 KILOMETRES AND RETURN. CONVEYANCE BY TENDER OR CONTRACT: CONVEYANCE UNDERTAKEN AS AND WHEN REQUIRED - THE CONVEYANCE BY CONTRACT OR AGREEMENT WITH ANY INDUSTRIAL OR COMMERCIAL CONCERN ON THE FOLLOWING ROUTES: (A) WITHIN THE MAGISTERIAL DISTRICT OF THE CAPE, BELLVILLE, WYNBERG, GOODWOOD, KUILS RIVER AND SIMONSTOWN OF THE EMPLOYEES IN THE EMPLOY OF SUCH CONCERN BETWEEN RESIDENTIAL AREA AND PLACE OF EMPLOYMENT WITHIN THE MAGISTERIAL DISTRICTS OF THE CAPE, BELLVILLE, WYNBERG, GOODWOOD, KUILS RIVER AND SIMONSTOWN ALONG ANY EXISTING BUS ROUTE OPERATED BY THE HOLDER OR ALONG ANY COMBINATION OF SUCH ROUTES WITH A DEVIATION FROM OR TO POINTS SITUATED ON EXISTING BUS ROUTES TO OR FROM POINTS SITUATED WITHIN A RADIUS OF 3 KM FROM SUCH ROUTES AND RETURN. TIMETABLE: AS AND WHEN REOUIRED. SCALE OF CHARGES: AS CONTRACTED (B) PERSONS ATTENDING SOCIAL FUNCTIONS OR OTHER PLACES OF AMUSEMENT OR SIGHTSEEING TOURS TO PLACES OF INTEREST OR ATTENDING PICNICS AND SPORTS. FROM ANY PLACE SITUATED NOT MORE THAN 2KM FROM ANY OTHER PLACE SITUATED NOT MORE THAN 2 KM FROM AN EXISTING AUTHORISED ROUTE OF THE HOLDER. (C) PERSONS ATTENDING HOSPITALS OR CLINICS FOR THE PURPOSE OF RECEIVING MEDICAL TREATMENT OR UNDERGOING MEDICAL EXAMINATIONS FROM ANY PLACE SITUATED NOT MORE THAN 2 KM FROM ANY EXISTING AUTHORISED ROUTE OR THE HOLDER TO HOSPITALS OR CLINICS SITUATED NOT MORE THAN 2KM FROM AN EXISTING AUTHORISED ROUTE OF THE HOLDER AND RETURN. GENERIC CONDITIONS IMPOSED ON THIS OPERATING LICENCE IN TERMS OF SECTION 57(5) OF THE NLTA 5/2009: A).THAT THE SERVICE AUTHORIZED BY THE OPERATING LICENCE IS PROVIDED WITH Α VEHICLE THAT IS AT ALL TIMES COMPLIANT WITH THE CONDITIONS OF THE NATIONAL ROAD TRAFFIC ACT (93 OF 1996) AND THE NATIONAL LAND TRANSPORT ACT (ACT 5 OF 2009). B).THAT THE SERVICE AUTHORIZED BY THE OPERATING LICENCES IS AT ALL TIMES PROVIDED IN A MANNER THAT IS SAFE FOR PASSENGERS AND THAT PASSENGERS ARE ΑТ ALL TIMES TREATED WITH RESPECT AND DIGNITY. C).THAT THE OPERATING LICENCE ONLY BE USED IN RESPECT OF THE VEHICLE SPECIFIED THEREIN. D).THE OPERATOR MUST ENSURE THAT THE DRIVER OF THE VEHICLE SPECIFIED IN THE

OPERATING LICENCE IS PROPERLY LICENCED AND HOLD THE REQUIRED PROFESSIONAL DRIVING PERMIT (PRDP). E). THAT THE OPERATOR AND HIS OR HER AUTHORISED EMPLOYEES ALWAYS MAINTAIN GOOD RELATIONS WITH THE GOVERNMENT DEPARTMENTS. F). THE OPERATOR OR HIS OR HER AUTHORISED EMPLOYEES MAY NOT THREATEN OR INTIMIDATE ANY PERSON OR FELLOW OPERATORS. G).WHERE THE OPERATOR OR HIS OR HER AUTHORISED EMPLOYEES IS INVOLVED IN VIOLENT CONFRONTATIONS, THE OPERATING LICENCE WILL BE SUMMARILY CANCELLED USING THE PROVISIONS OF SECTION 79 OF THE NLTA. H).THE OPERATOR AND HIS OR HER AUTHORISED EMPLOYEES MAY NOT DISRUPT ANY GOVERNMENT MEETINGS. I).THE VEHICLE SPECIFIED IN THIS OPERATING LICENCE IS REGISTERED IN THE NAME OF THE OPERATING LICENCE HOLDER J).A DUPLICATE ORIGINAL OPERATING LICENCE MARKED "FOR THE FILE" HAS BEEN ISSUED FOR THE SAME VEHICLE. THE SERIAL NUMBER OF THIS FACE VALUE DOCUMENT IS 3440602. THIS DUPLICATE DOCUMENT MUST BE KEPT IN A SAFE PLACE BY THE OPERATOR (NOT IN THE VEHICLE) AND CANNOT BE USED TO PROVIDE ANY FORM OF PUBLIC TRANSPORT SERVICE. K.WHERE THE ORIGINAL OPERATING LICENCE "MARKED FOR THE VEHICLE" IS LOST OR DAMAGED, THE HOLDER MUST IMMEDIATELY APPLY FOR A DUPLICATE OPERATING LICENCE. THE DUPLICATE ORIGINAL OPERATING LICENCE MARKED "FOR THE FILE" MAY HOWEVER BE USED BY THE OPERATOR DURING COURT CASES TO SHOW THAT THE VEHICLE IS LINKED TO A VALID OPERATING LICENCE. L).WHERE THE DUPLICATE ORIGINAL OPERATING LICENCE MARKED "FOR THE FILE" IS USED TO PROVIDE A PUBLIC TRANSPORT SERVICE WITH A VEHICLE NOT SPECIFIED THEREIN (DIFFERENT REGISTRATION, CHASSIS OR ENGINE NUMBER), THE OPERATING LICENCE WILL BE SUMMARILY WITHDRAWN USING THE PROVISIONS OF SECTION 79 OF THE NATIONAL LAND TRANSPORT ACT (ACT NO.5 OF 2009). IN SUCH CASES, THE OPERATOR WILL HAVE TO SURRENDER BOTH ORIGINAL OPERATING LICENCES AS WELL AS DISTINGUISHING MARKS RELATING TO THE SERVICE. OP.8246955. (2) G.A.B.S. (PTY) LTD ID NO 920123407. (3) DISTRICT: GANYESA. POSTAL ADDRESS: P.O. BOX 1795, CAPE TOWN, 8000. (4) NEW APPLICATION. (5) 1 X 91 PASSENGERS. (6) THE CONVEYANCE OF PERSONS ON A PARTICULAR BUS ROUTE. (7) AUTHORITY: BUS ROUTES: ******** PASSENGERS AND THEIR PERSONAL EFFECTS, LUGGAGE AND PARCELS WITHIN THE MAGISTERIAL DISTRICTS OF THE CAPE, WYNBERG, BELLVILLE, SIMONSTOWN, GOODWOOD AND KUILSRIVER AND PASSENGERS AND THEIR PERSONAL EFFECTS, LUGGAGE AND PARCELS OVER THE FOLLOWING ROUTES CITY - BLOUBERG - MELKBOSSTRAND - FROM RIEBEECK STREET, ADDERLEY STREET, HEERENGRACHT, HERTZOG BOULEVARD, PIROW STREET, NATIONAL ROAD, MARINE DRIVE, PAARDEN ISLAND ROAD, CARLISLE STREET, NEPTUNE STREET, SERVICE ROAD, SECTION STREET, KOEBERG ROAD TO KILLARNEY, THEN BLOUBERG MAIN ROAD, OTTO DU PLESSIS DRIVE, SIR DAVID BAIRD DRIVE, BLOUBERG, THEN ALONG SIR BAIRD DRIVE, OTTO DU PLESSIS DRIVE, 11TH AVENUE (MELKBOSSTRAND), MOSTERT STREET, TO TERMINUS ΙN

6TH AVENUE: RETURNING VIA 6TH AVENUE, OTTO DU PLESSIS DRIVE, THEN SAME ROUTE AS FAR AS HEERENGRACHT, HANS STRIJDOM AVENUE, LONG STREET TO RIEBEECK STREET. SCOTTSDENE (KRAAIFONTEIN) - HOCROFT FARM - DURBANVILLE FROM SCOTTSDENE (KRAAIFONTEIN) ALONG THE OLD PAARL ROAD LEFT INTO AND ALONG THE FISANTEKRAAL - AGTER PAARL ROAD THEN LEFT INTO AND ALONG THE MALMESBURY - DURBANVILLE ROAD TO A TERMINAL POINT IN DURBANVILLE. RETURN VIA THE SAME ROUTE. BELLVILLE STATION - KRAAIFONTEIN - SCOTTSDENE AND DE NOVO FROM BLANCKENBERG STREET AND/OR CHARL MALAN STREET ALONG RAILWAY STREET, WILSHAMER STREET, CHARL MALAN STREET, DURBAN STREET, VOORTREKKER ROAD, OT D PAARL ROAD, AS FAR AS DE NOVO - RETURNING VIA OLD PAARL ROAD, VOORTREKKER ROAD, DURBAN STREET, RAILWAY STREET, BLANCKENBERG STREET AND WILSHAMMER STREET TO CHARL MALAN STREET. BELLVILLE STATION - BLACKHEATH - LAYMORE FARM FROM BELLVILLE STATION, VIA SOUTH STREET, BLANCKENBERG STREET, WILSHAMMER STREET, CHARL MALAN STREET, VOORTREKKER ROAD, STRAND ROAD, STATION ROAD ΤO KUILS RIVER STATION, RETURNING TO STRAND ROAD AND CONTINUING AS FAR AS: A. JUNCTION OF WIMBLEDON ROAD, THEN ALONG WIMBLEDON ROAD TO B.M.C. MOTOR COMPANY WORKS, RETURNING VIA SAME ROUTE TO BELLVILLE STATION. B. LAYMORE FARM, RETURNING VIA SAME ROUTE TO BELLVILLE STATION. EERSTE RIVER - KLEINVLEI ***** FROM EERSTE RIVER STATION VIA THE STRAND ROAD THEN ALONG KLEINVLEI STREET AND KEEROM STREET TO A POINT AT THE END OF THE EXISTING KEEROM STREET NEAR ITS INTERSECTION WITH PROTEA AVENUE. RETURN VIA THE SAME ROUTE TO EERSTE RIVER STATION. MOWBRAY - CALTEX REFINERY - POTSDAM ******************************** FROM MOWBRAY VIA DURBAN ROAD, KLIPFONTEIN ROAD, ATHLONE, KLIPFONTEIN ROAD, VANGUARD DRIVE, GUNNERS CIRCLE, VANGUARD DRIVE AND BOUNDARY ROAD AND MALMESBURY NATIONAL ROAD (N7), TO CALTEX (AFRICA) LIMITED REFINERY AND POTSDAM. KILLARNEY - NUCLEAR POWER STATION AT DUINEFONTEIN FROM THE CAMBRIDGE HOTEL, MILNERTON VIA KOEBERG ROAD TO KILLARNEY THEN VTA BLOUBERG MAIN ROAD, OTTO DU PLESSIS DRIVE, SIR DAVID BAIRD DRIVE, BLOUBERG THEN ALONG SIR DAVID BAIRD DRIVE, OTTO DU PLESSIS DRIVE, 11TH AVENUE (MELKBOSSTRAND) MOSTERT STREET AS FAR AS MELKBOSSTRAND TERMINUS IN 6TH AVENUE THEN ALONG THE DUINEFONTEIN ROAD AS FAR AS THE NUCLEAR POWER STATION AT DUINEFONTEIN. RETURN VIA THE SAME ROUTE. HANOVER PARK - FIRGROVE (DIRECT)

FROM FIRGROVE STATION ROAD, INTO VOORTREKKER ROAD PASS FAURE STATION, LEFT INTO THE STELLENBOSCH NATIONAL ROAD, RIGHT INTO OLD STRAND ROAD, LEFT INTO THE KUILS RIVER NATIONAL ROAD, RIGHT INTO THE SWARTKLIP ROAD, OVER THE RAILWAY CROSSING TO CROSSROADS AT PHILIPPI. ALONG LANSDOWNE ROAD INTO HANOVER PARK AVENUE, SURRAN ROAD, STONELANDS ROAD, LONSTON ROAD, TO A TERMINAL POINT IN LANSPORT ROAD, HANOVER PARK TERMINUS. RETURN VIA THE SAME ROUTE. FIRGROVE - HANOVER PARK (VIA COAST ROAD) FROM FIRGROVE STATION VIA OLD STRAND ROAD LEFT INTO AND ALONG STELLENBOSCH ROAD OVER NATIONAL ROAD (N2) BRIDGE INTO THE COASTAL ROAD (BADEN POWELL DRIVE) RIGHT INTO AND ALONG SWARTKLIP ROAD LEFT INTO LANSDOWNE ROAD RIGHT INTO HEIN ROAD LEFT INTO LANSDOWNE ROAD AS FAR AS HANOVER PARK TERMINUS. RETURN VIA THE SAME ROUTE. DASSENBERG - KILLARNEY **************** FROM DASSENBERG - SIDING AND CHATSWORTH ALONG THE LOCAL ROAD TO ITS INTERSECTION WITH CAPE TOWN/MALMESBURY NATIONAL ROAD (N7) ALONG THE NATIONAL ROAD TO ITS INTERSECTION WITHIN THE ROAD LEADING TO POTSDAM. THROUGH POTSDAM TO AN INTERCHANGE POINT AT KILLARNEY. RETURN VIA SAME ROUTE. KILLARNEY - HANOVER PARK FROM KILLARNEY VIA KOEBERG ROAD, PLATTERKLOOF ROAD, MALMESBURY NATIONAL ROAD (N7), VANGUARD DRIVE, HEIN ROAD AND LANSDOWNE ROAD TO HANOVER PARK TERMINUS. RETURN VIA SAME ROUTE. DASSENBERG SIDING - CAPE TOWN VIA NATIONAL ROAD FROM DASSENBERG SIDING VIA CHATSWORTH AND GROENRIVIER ONTO AND ALONG THE NATIONAL ROAD (N7), KOEBERG ROAD, VOORTREKKER ROAD, ALBERT ROAD, RUSSEL STREET, SIR LOWRY ROAD, PIROW STREET OVER PIROW BRIDGE TO TERMINAL POINT ON THE CAPE TOWN GOLDEN ACRE. RETURN VIA THE SAME ROUTE, SUBJECT TO THE CONDITION THAT ON THE FORWARD JOURNEY TO CAPE TOWN NO PASSENGERS BE PICKED UP ALONG THE NATIONAL ROAD (N7) AND ON THE RETURN JOURNEY FROM CAPE TOWN NO PASSENGERS BE SET DOWN ALONG THE NATIONAL ROAD (N7). MALMESBURY ROUTE DESCRIPTION: ***** A) MALMESBURY VIA ABBOTSDALE/KILLARNEY - CAPE TOWN DEPART MALMESBURY TERMINUS IN ZAMIA STREET, LEFT JAKARANDA, LEFT UNKNOWN STREET, LEFT IRIS, RIGHT GARDENIA, RIGHT HANEKOM, LEFT LEEUBEKKIE, LEFT HIVICUS, RIGHT GARDENIA, LEFT FRAISIA, LEFT ACRELAAN, RIGHT JAKARANDA, RIGHT ACACIA, LEFT DISIA, RIGHT ABBOTSDALE ROAD, LEFT N7, RIGHT POTSDAM, KOEBERG ROAD, (VIA KILLARNEY) KOEBERG ROAD, RIGHT VOORTREKKER ROAD, RIGHT AROUND SALT RIVER TRAFFIC CIRCLE INTO ALBERT ROAD, NEWMARKET ROAD, STRAND STREET EXT., LEFT BUITEKANT STREET TO CAPE TOWN, GOLDEN ACRE. B) CAPE TOWN - MALOMESBURY VIA KILLARNEY/ABBOTSDALE DEPART FROM CAPE GOLDEN ACRE, TO BUITEKANT STREET RIGHT STRAND STREET EXT, NEWMARKET ROAD, ALBERT ROAD, INTO SALT RIVER TRAFFIC CIRCLE ARUND LEFT

VOORTREKKER ROAD, LEFT KOEBERG ROAD (VIA KILLARNEY) KOEBERG ROAD, POTSDAM, LEFT N7 RIGHT ABBOTDALE ROAD, LEFT DISIA, RIGHT ACACIA, LEFT JAKARANDA, LEFT ACRELAAN RIGHT FRAISIA RIGHT GARDENIA LEFT HIVICUS, RIGHT LEEUBEKKIE RIGHT HANEKOM LEFT GARDENIA, LEFT IRIS, RIGHT UNKNOWN STREET, RIGHT JAKARANDA, RIGHT ZAMIA STREET, TO MALMESBURY TERM. C) CAPE TOWN - WESBANK (MALMESBURY) VIA KILLARNEY/ABBOTSDALE DEPART FROM CAPE TOWN TO BUITEKANT STREET RIGHT, RIGHT STRAND STREET EXT., NEWMARKET ROAD, ALBERT ROAD, INTO SALT RIVER TRAFFIC CIRCLE AROUND LEFT VOORTREKKER ROAD, LEFT KOEBERG (VIA KILLARNEY) KOEBERG ROAD, POTSDAM, LEFT N7 RIGHT ABBOTSDALE ROAD, LEFT DISIA, RIGHT ACACIA, LEFT JAKARANDA, LEFT ACRELAAN, RIGHT FRAISIA, RIGHT GARDENIA, LEFT HIVICUS, RIGHT LEEUBEKKIE, RIGHT HANEKOM, LEFT GARDENIA, LEFT IRIS, RIGHT UNKNOWN STREET, RIGHT JAKARANDA, RIGHT ZAMIA STREET, IN VIA MALMESBURY TERM VIA IRIS ROAD, ALPHA. RIGHT MYRTLE ROAD, RIGHT THEN WESTBANK PARKING AREA. D) WESBANK (MALMESBURY) - CAPE TOWN VIA ABBOTSDALE/KILLARNEY DEPART FROM WESBANK PARKING AREA, THEN LEFT MYRTLE ROAD, RIGHT ALPHA, IRIS ROAD VIA MALMESBURY TERMINUS IN ZAMIA STREET, LEFT JAKARANDA, LEFT UNKNOWN STREET, LEFT IRIS, RIGHT GARDENIA, RIGHT HANEKOM, LEFT LEEUBEKKIE, LEFT HIVICUS, RIGHT GARDENIA, LEFT FRAISIA, LEFT ACRELAAN, RIGHT JAKARANDA, RIGHT ACACIA, LEFT DISIA, RIGHT ABBOTSDALE ROAD, LEFT N7, RIGHT POTSDAM, KOEBERG ROAD, (VIA KILLLARNEY) KOEBERG ROAD, RIGHT VOORTREKKER ROAD, RIGHT AROUND SALT RIVER TRAFFIC CIRCLE INTO ALBERT ROAD, NEWMARKET ROAD, STRAND STREET EXT., LEFT BUITEKANT STREET TO CAPE TOWN GOLDEN ACRE. E) MALMESBURY - A.D.E. VIA ABBOTSDALE/KALBASKRAAL/ATLANTIS IND DEPART MALMESBURY TERMINUS IN ZAMIA STREET, LEFT JAKARANDA, LEFT UNKNOWN STREET, LEFT IRIS, RIGHT GARDENIA, RIGHT HANEKOM, LEFT LEEUBEKKIE, LEFT HIVICUS, RIGHT GARDENIA, LEFT FRAISIA, LEFT ACRELAAN, RIGHT JAKARANDA, RIGHT ACACIA, LEFT DISIA, RIGHT ABBOTSDALE ROAD, LEFT N7, LEFT INTO KALBASKRAAL ROAD, THEN RETURN VIA KALBASKRAAL ROAD TOWARDS N7, THEN TURN LEFT ONTO N7, RIGHT KLEIN DASSENBERG DRIVE, RIGHT MELKBOS (ATLANTIS IND), LEFT CHRISTOPHER STARKE, THEN ACROSS CHAREL UYS INTO CHRISTOPHER STARKE, LEFT JOHN VAN NIEKERK, THEN OVER CHAREL UYS INTO JOHAN VAN NIEKERK, THEN RIGHT NEIL HARE, RIGHT CHARLES PIERS, RIGHT VIA WILLIAM GOURLAY TO A.D.E. F) A.D.E. MALMESBURY VIA ATLANTIS IND/KALBASKRAAL/ABBOTSDALE DEPART FROM A.D.E. TO GOURLAY WILLIAM VIA LEFT CHARLES PIERS, LEFT NEIL HARE, THEN LEFT JOHN VAN NIEKERK, INTO CHAREL UYS, THEN OVER JOHAN VAN NIEKERK, CHRISTOPHER STARKE, INTO CHAREL UYS, THEN CHRISTOPHER STARKE, RIGHT (ATLANTIS IND) MELKBOS LEFT KLEIN DASSENBERG DRIVE, LEFT N7 ONTO TURN RIGHT N7 RIGHT TOWARDS KALBASKRAAL ROAD, VIA THEN RETURN RIGHT ABBOTSDALE ROAD, LEFT DISIA, RIGHT ACACIA, LEFT JAKARANDA, LEFT ACRELAAN, RIGHT FRAISIA, RIGHT GARDENIA, LEFT HIVICUS, RIGHT LEEUBEKKIE RIGHT HANEKOM, LEFT GARDENIA, LEFT IRIS, RIGHT UNKNOWN STREET, JAKARANDA, RIGHT ZAMIA STREET, TO MALMESBURY TERM. G) MALMESBURY VIA ABBOTSDALE/KALBASKRAAL/KILLARNEY - CAPE TOWN

DEPART MALMESBURY TERMINUS IN ZAMIA STREET, LEFT JAKARANDA, LEFT UNKNOWN STREET, LEFT IRIS, RIGHT GARDENIA, RIGHT HANEKOM, GARDENIA, RIGHT HANEKOM, LEFT LEEUBEKKIE, LEFT HIVICUS, RIGHT GARDENIA, LEFT FRAISIA, LEFT ACRELAAN, RIGHT JAKARANDA, RIGHT ACACIA, LEFT DISIA, RIGHT ABBOTSDALE ROAD, LEFT Ν7, RIGHT POTSDAM, KOEBERG ROAD, (VIA KILLARNEY) KOEBERG ROAD, RIGHT VOORTREKKER ROAD, RIGHT AROUND SALT RIVER TRAFFIC CIRCLE INTO ALBERT ROAD. NEWMARKET ROAD, STRAND STREET EXT., LEFT BUITEKANT STREET TO CAPE TOWN GOLDEN ACRE. H) CAPE TOWN - MALMESBURY VIA KILLARNEY / KALBASKRAAL / ABBOTSDALE DEPART FROM CAPE TOWN GOLDEN ACRE TO BUITEKANT STREET, RIGHT STRAND STREET, EXT NEWMARKET ROAD, ALBERT ROAD, INTO SALT RIVER TRAFFIC CIRCLE AROUND LEFT VOORTREKKER ROAD, LEFT KOEBERG ROAD, (VIA KILLARNEY) KOEBERG ROAD, POTSDAM LEFT N7 RIGHT ABBOTSDALE ROAD, LEFT DISIA LEFT JARKANDA, RIGHT ACRELAAN, RIGHT FRAISIA, RIGHT GARDENIA LEFT HIVICUS, RIGHT LEEUBEKKIE, RIGHT HANEKOM, LEFT GARDENIA, LEFT IRIS RIGHT UNKNOWN STREET, RIGHT JAKARANDA, RIGHT ZAMIA STREET, TO MALMESBURY TERM. I) MALMESBURY - PHILIDELHIA ***** DEPART MALMESBURY TERMINUS VIA MALMESBURY MAIN ROAD, LEFT OLD MAMRE / DARLING ROAD, LEFT PHILAPDELPHIA ROAD TO PHILADELPHIA TERMINUS. J) PHILADELPHIA - MALMESBURY ************************ DEPART FROM RIGHT PHILAPDELPHIA ROAD TO PHILADELPHIA TERMINUS, RIGHT OLD MAMRE/DARLING ROAD, MALMESBURY TERMINUS VIA MALMESBURY MAIN ROAD. K) MALMESBURY - DASSENBERG VIA ABBOTSDALE/KALBASKRAAL DEPART MALMESBURY TERMINUS IN ZAMIA STREET, LEFT JAKARANDA, LEFT UNKNOWN STREET, LEFT IRIS, RIGHT GARDENIA, RIGHT HANEKOM, LEFT LEEUBEKKIE, LEFT HIVICUS, RIGHT GARDENIA, LEFT FRAISIA, LEFT ACRELAAN, RIGHT JAKARANDA, RIGHT ACACIA, LEFT DISIA, RIGHT ABBOTSDALE ROAD, RIGHT N7 LEFT DASSENBERG MAIN ROAD TO DASSENBERG TERMINUS L) DASSENBERG - MALMESBURY DEPART FROM DASSENBERG TERM TO DASSEBERG MAIN ROAD, RIGHT DARLING ROAD/OLD MAMRE INTO MALMESBURY ROAD, VIA MALMESBURY. M) MALMESBURY - DASSENBERG ***** DEPART MALMESBURY TERMINUS VIA MALMESBURY ROAD LEFT INTO OLD MAMRE/DARLING ROAD, LEFT DASSENBERG MAIN ROAD TO DASSENBERG TERMINUS. N) CHATSWORTH VIA DASSENBERG - MALMESBURY ***** DEPART CHATSWORTH TERMINUS IN QUEENS ROAD, LEFT HUDSONSEN ROAD, RIGHT 1ST AVENUE, LEFT MALMESBURY ROAD, RIGHT LINKS, RIGHT MOUNTVIEW ROAD, RIGHT 2NDAVENUE, LEFT ABBOT STREET, RIGHT 5TH AVENUE INTO CHATSWORTH MAIN ROAD, LEFT

DASSENBERG MAIN ROAD, LEFT N7, VIA MALMESBURY ROAD TO MALMESBURY TERMINUS. O) MALMESBURY - CHATSWORTH VIA DASSENBERG DEPART FROM MALMESBURY TERMINUS TO MALMESBURY ROAD VIA N7 RIGHT DASSENBERG MAIN ROAD, RIGHT CHARTWORTH MAIN ROAD, INTO 5TH AVENUE, LEFT ABBOT STREET, RIGHT 2ND AVENUE LEFT MOUNTVIEW ROAD LEFT LINKS, LEFT MALMESBURY ROAD, RIGHT 1ST AVENUE, LEFT HUDSONSEN ROAD, RIGHT QUEENS ROAD, IN CHATWORTH TERM. P) DARLING - MALMESBURY ****** DEPART DARLING TERMINUS IN 17TH AVENUE, LEFT DURBAN ROAD, LEFT CALEDON, RIGHT CHURCH STREET, LEFT INTO OLD MAMRE/DARLING STREET, LEFT MALMESBURY ROAD TO TERMINUS. Q) MALMESBURY - DARLING ***** DEPART FROM TERMINUS TO MALMESBURY RIGHT DARLING/OLD MAMRE INTO RIGHT CHURCH STREET LEFT CALEDON, RIGHT DURBAN ROAD, RIGHT 17TH AVENUE DARLING TERMINUS. MALMESBURY - CAPE TOWN NOT MORE THAN 15 RESIDENTS OF MALMESBURY AND KALBASKRAAL AND RESIDENTS OF MALMESBURY, ABBOTSDALE, KALBASKRAAL AND VAN SCHOORSDRIF - EMPLOYED OR AT SCHOOL IN CAPE TOWN AND VICINITY - BETWEEN WESBANK, MALMESBURY AND THE STATION DECK, CAPE TOWN VIA - THE SAME ROUTE. ABBOTSDALE - CAPE TOWN ***** FROM MALMESBURY ALONG NATIONAL ROAD, AS FAR AS ROAD LEADING TO ABBOTSDALE, THEN THROUGH ABBOTSDALE AND KALBASKRAAL BACK INTO AND ALONG THE NATIONAL ROAD, TYGERVALLEY ROAD, KOEBERG ROAD, THROUGH MILNERTON AND BROOKLYN INTO MAITLAND THEN VIA VOORTREKKER ROAD, ALBERT ROAD, RUSSEL STREET, SIR LOWRY ROAD AND PIROW STREET, TO TERMINAL POINT ON THE CAPE TOWN STATION DECK. RETURNING VIA THE SAME ROUTE AS FAR AS THE TERMINAL POINT IN ABBOTSDALE, THEN BACK ONTO AND ALONG THE OLD CAPE TOWN/MALMESBURY ROAD INTO MALMESBURY. PHILADELPHIA - CAPE TOWN ******************* FROM MALMESBURY ALONG THE OLD MALMESBURY/CAPE TOWN ROAD AS FAR AS THE ROAD LEADING INTO ABBOTSDALE - RETURNING TO MALMESBURY VIA THE SAME ROUTE AND THEN VIA NATIONAL ROAD, THROUGH PHILADELPHIA TO VAN SCHOORSDRIFT, THEN VIA STEELWATER AND KALKFONTEIN, BACK ONTO AND ALONG THE NATIONAL ROAD AND KOEBERG ROAD, THROUGH MILNERTON INTO MAITLAND, THEN VIA VOORTREKKER ROAD, ALBERT ROAD, RUSSEL STREET, SIR LOWRY ROAD AND PIROW STREET TO TERMINAL POINT ON THE CAPE TOWN STATION DECK. RETURNING VIA THE SAME ROUTE AS FAR AS THE TERMINAL POINT IN ABBOTSDALE THEN BACK ONTO AND ALONG THE NATIONAL ROAD INTO MALMESBURY. KALBASKRAAL - CAPE TOWN FROM MALMESBURY ALONG OLD MALMESBURY/CAPE TOWN ROAD INTO ABBOTSDALE THEN RETURNING TO AND ALONG SAME ROAD THROUGH KALBASKRAAL ONTO AND ALONG THE NATIONAL ROAD, TIGERVALLEY ROAD AND KOEBERG ROAD, THROUGH MILNERTON INTO

MAITLAND THEN VIA VOORTREKKER ROAD, ALBERT ROAD, RUSSEL STREET, SIR LOWRY ROAD, PIROW STREET TO TERMINAL POINT ON THE CAPE TOWN STATION DECK. RETURNING VIA THE SAME ROUTE. MALMESBURY - CAPE TOWN (NATIONAL ROAD) ***** FROM MALMESBURY ALONG NATIONAL ROAD AND KOEBERG ROAD, THROUGH MILNERTON INTO MAITLAND THEN VIA VOORTREKKER ROAD, ALBERT ROAD, RUSSEL STREET, SIR LOWRY ROAD, PIROW STREET TO TERMINAL POINT ON THE CAPE TOWN STATION DECK. RETURN VIA THE SAME ROUTE. MAMRE - CAPE TOWN (VIA PELLA) -FROM MAMRE VIA MAMRE LOCAL ROAD, DARLING ROAD AND MISSION ROAD TO PELLA, BACK ONTO AND ALONG THE DARLING ROAD AND CAPE TOWN/MALMESBURY NATIONAL ROAD, ALONG NATIONAL ROAD AND KOEBERG ROAD THROUGH POTSDAM, KILLARNEY, MILNERTON AND BROOKLYN ONTO VOORTREKKER ROAD, NEWMARKET STREET, RUSSEL STREET, SIR LOWRY ROAD, PIROW STREET, OVER PIROW BRIDGE TO TERMINAL POINT ON CAPE TOWN STATION DECK. RETURN VIA THE SAME ROUTE. MAMRE - CAPE TOWN VIA PELLA, PAARL/CAPE TOWN AND MALMESBURY/CAPE TOWN NATIONAL ROAD: ** FROM MAMRE VIA LOCAL ROAD, DARLING ROAD AND MISSION ROAD INTO PELLA, THEN VIA DARLING ROAD, MALMESBURY/CAPE TOWN NATIONAL ROAD, PAARL/CAPE TOWN NATIONAL ROAD, KOEBERG ROAD, VOORTREKKER ROAD, ALBERT ROAD, NEWMARKET STREET, RUSSEL STREET, SIR LOWRY ROAD, PIROW STREET OVER PIROW BRIDGE TO CAPE TOWN STATION DECK. RETURN VIA THE SAME ROUTE. MAMRE - CAPE TOWN (VIA MELKBOSSTRAND) ******************************* FROM MAMRE VIA MAMRE LOCAL ROAD AND DARLING ROAD TO ITS INTERSECTION WITH CAPE TOWN/DARLING ROAD, ALONG MELKBOSSTRAND/DARLING ROAD TO MELKBOSSTRAND, THEN ALONG THE COAST ROAD TO BLOUBERGSTRAND, THEN VIA KILLARNEY, MILNERTON AND BROOKLYN ONTO VOORTREKKER ROAD AT MAITLAND, CONTINUING ALONG VOORTREKKER ROAD, ALBERT ROAD, NEWMARKET STREET, RUSSEL STREET, SIR LOWRY ROAD, PIROW STREET OVER PIROW BRIDGE TO TERMINAL POINT ON THE CAPE TOWN STATION DECK. RETURN VIA THE SAME ROUTE. MAMRE - CAPE TOWN (VIA DASSENBERG, CHATSWORTH AND ADDERLEY ROAD) FROM MAMRE VIA SAXONWORLD, CHATSWORTH AND DASSENBERG ONTO NATIONAL ROAD, THEN VIA PHILADELPHIA, ADDERLEY ROAD, DURBANVILLE, BELLVILLE, VOORTREKKER ROAD, ALBERT ROAD, NEWMARKET STREET, RUSSEL STREET, SIR LOWRY ROAD, PIROW STREET OVER PIROW BRIDGE TO TERMINAL POINT ON THE CAPE TOWN STATION DECK. RETURN VIA THE SAME ROUTE. DARLING - MAMRE - CAPE TOWN (VIA PAARDEN EILAND) FROM TERMINAL POINT AT THE ENTRANCE TO THE TOWNSHIP AT DARLING, THROUGH MAMRE ALONG DARLING ROAD TO ITS JUNCTION WITH THE MALMESBURY/CAPE TOWN NATIONAL ROAD, THEN VIA POTSDAM, KILLARNEY, MILNERTON, KOEBERG ROAD, WYATT STREET (PAARDEN EILAND) SECTION STREET, MARINE DRIVE, TABLE BAY BOULEVARD (WOODSTOCK), LOWER CHURCH STREET, NEW MARKET STREET, RUSSEL STREET, SIR LOWRY ROAD, PIROW STREET, PIROW BRIDGE TO TERMINAL POINT ON CAPE TOWN STATION DECK. RETURN VIA THE SAME ROUTE. NYANGA/GUGULETU TO CALTEX REFINERY/POTSDAM FROM NYANGA TERMINUS VIA GUGULETU AND ROADS NY6 AND NY1 TO KLIPFONTEIN ROAD

THEN VIA: (A) VANGUARD DRIVE (AND LANGA) AND GUNNERS CIRCLE; AND/OR (B) NYANGA WEST ROAD, BOUNDARY ROAD, VANGUARD DRIVE, MALMESBURY NATIONAL ROAD TO CALTEX (AFRICA) LIMITED REFINERY AND POTSDAM AND RETURN VIA THE SAME ROUTE. MFULENI TO KUILS RIVER STATION VIA BLACKHEATH STATION: ROUTE A:- FROM MFULENI TOWNSHIP VIA UNNAMED ACCESS ROAD. FROM TOWNSHIP, UNNAMED ROAD, UNNAMED ROAD, UNNAMED ROAD, UNNAMED ROAD, UNNAMED ROAD, UNNAMED ROAD, MAIN ROAD, CAMPAGNE STREET, FABRIEK STREET, UNNAMED ROAD, SAMMY ROAD, STATION ROAD. RETURN VIA THE SAME ROUTE. ROUTE B - MFULENI TO KUILS RIVER STATION VIA NOOIENSFONTEIN ROAD - FROM MFULENI TOWNSHIPS VIA UNNAMED ROAD. FROM TOWNSHIPS, UNNAMED ROAD, NOOIENSFONTEIN ROAD, RAILWAY BRIDGE, DE KUILERN STREET, MURRAY STREET, UNNAMED ROAD, SAMMY ROAD, STATION ROAD. RETURN VIA THE SAME ROUTE. ROUTE C: - MFULENI - NYANGA AND GUGULETU - FROM MFULENI VIA UNNAMED ROAD, THEN ALONG OLD STRAND - CAPE TOWN ROAD TO ITS JUNCTION WITH NATIONAL ROAD N2 AT SWARTKLIP JUNCTION. THEN VIA NATIONAL ROAD N2 AS FAR AS BORCHARDS QUARRY ROAD. THEN ALONG BORCHARDS QUARRY ROAD, NY108, OWEN DRIVE, MILLERS STREET, ZWELITSHA DRIVE, SITHANDATU AVENUE, TERMINUS STREET, NY78, NY1, NY109 TO TERMINUS AT HEIDEVELD STATION. RETURN JOURNEY VIA THE SAME ROUTE. ROUTE D - MFULENI - FAURE - FROM MFULENI VIA UNNAMED ROAD THEN ALONG OLD CAPE TOWN - STRAND ROAD AS FAR AS FAURE. RETURN VIA THE SAME ROUTE. KHAYELITSHA - SOMERSET WEST FROM KHAYELITSHA BUS TERMINUS VIA KHAYELITSHA, LINK ROAD TO SITE C (SITE SERVICE CAMP), THROUGH SITE C TO SWARTKLIP ROAD, RIGHT ONTO KUILS RIVER FREEWAY, ONTO N2 TOWARDS SOMERSET WEST, LEFT R44, RIGHT MAIN ROAD, RIGHT CHURCH STREET TO SOMERSET WEST BUS TERMINUS. RETURN OVER THE REVERSE OF THE ABOUT ROUTE. ATLANTIS ****** A) ATLANTIS - SAXONSEA (INTERNAL) ******************************* FROM C/O STARKE AND C. UYS VIA C UYS, KERRIA STREET, GARDENIA STREET, OVER CHAREL UYS STREET INTO GARDENIA STREET, GROSVENORE, PALMER, MEERMIN, REYGERSDAL, CHAREL UYS, SAMPSON RIGHT AROUND WESFLEUR, ANNA LANE VIA GROSVENOR TO SAXONSEA TERMINUS AND RETURN. B) ATLANTIS - CNR HEIN AND KLIPFONTEIN ROAD, CAPE TOWN METROPOLITAN AREA ** DEPART SAXONSEA TERMINUS, GROSVENOR, ANNA LANE, BRUTUS, CHAREL UYS, REYGERSDAL, MEERMIN, PALMER AVENUE, GROSVENOR INTO GARDENIA, KERRIA, CHAREL UYS, DASSENBERG DRIVE, WESTCOAST ROAD, BLAAUWBERG (VIA TABLE VIEW SHOPPING CENTRE), KOEBERG ROAD, (VIA KILLARNEY TERMINUS), MONTAGUE DRIVE, BOSMANDAM ROAD, N7, VANGUARD DRIVE, KLIPFONTEIN ROAD, HEINS ROAD, LANSDOWNE ROAD, OTTERY ROAD, LONEDOWN ROAD, STONELANDS ROADS, SURREN ROAD, HANOVER PARK TERMINUS AND RETURN. C) ATLANTIS (WESFLEUR) - MAMRE AND RETURN FROM A.D.E. VIA WILLIAM GOURLAY, CHARLES PIERS, NIEL HARE ROAD, JOHN VAN

NIEKERK STREET, CHAREL UYS DRIVE, CHRISTOPHER STARKE, CHAREL UYS DRIVE, OLD MAMRE/DARLING ROAD, MAMRE MAIN ROAD, AROUND TRAFFIC CIRCLE, ENON ROAD, PARADISE ROAD, SILVERSTREAM ROAD, TO CNR. OLD MAMRE/DARLING ROAD AND RETURN. D) ATLANTIS (WESFLEUR) - MALMESBURY AND RETURN ***** FROM A.D.E. VIA WILLIAM GOURLAY, CHARLES PIERS, NIEL HARE ROAD, JOHN VAN NIEKERK STREET, CHAREL UYS, JOHAN VAN NIEKERK STREET, CHRISTOPHER STARKE, CHAREL UYS, MELKBOS STREET (ATLANTIS INDUSTRIA), KLEIN DASSENBERG DRIVE, Ν7 TOWARDS KALBASKRAAL ROAD, ONTO KALBASKRAAL ROAD, N7, ABBOTSDALE ROAD, DISTA STREET, ACACIA STREET, JAKARANDA STREET, ACRELAAN, FRAISIA STREET, GARDENTA STREET, HIVICUS STREET, LEEUBEKKIE STREET, HANEKOM STREET, GARDENIA STREET, IRIS STREET, JAKARANDA STREET, ZAMIA STRAAT, MALMESBURY TERMINUS AND RETURN. TO AND FROM MITCHELLS PLAIN ******************************** A) MITCHELLS PLAIN - NYANGA STATION ********** FROM THE TERMINUS IN MITCHELLS PLAIN (TOWN CENTRE), EISLEBEN ROAD OR WELTEVREDEN ROAD, LANSDOWNE ROAD, DUINEFONTEIN ROAD, NYANGA STATION AND RETURN. B) MITCHELLS PLAIN - MANNENBERG TERMINUS MITCHELLS PLAIN TERMINUS (TOWN CENTRE), EISLEBEN ROAD OR WELTEVREDEN ROAD, LANSDOWNE ROAD, VYGEKRAAL STREET, MANENBERG TERMINUS AND RETURN. C) MITCHELLS PLAIN - BLUE WATERS HOLIDAY RESORT FROM TERMINUS IN MITCHELLS PLAIN (TOWN CENTRE), VIA SWARTKLIP ROAD TO THE MUNICIPAL OFFICE IN BLUE WATERS HOLIDAY RESORT AND RETURN. D) MITCHELLS PLAIN - SWARTKLIP INDUSTRIA FROM TERMINUS IN MITCHELLS PLAIN (TOWN CENTRE) VIA MORGENSTER TO THE TERMINUS AT SWARTKLIP INDUSTRIA AREA AND RETURN. E) MITCHELLS PLAIN - CROSSROADS FROM TERMINUS IN MITCHELLS PLAIN (TOWN CENTRE) VIA EISLEBEN ROAD TO TERMINUS IN CROSSROADS AND RETURN. F) MITCHELLS PLAIN TERMINUS - MITCHELLS PLAIN RAILWAY STATION BETWEEN TERMINUS IN MITCHELLS PLAIN (TOWN CENTRE) AND THE RAILWAY STATION IN MITCHELLS PLAIN AND RETURN. G) MITCHELLS PLAIN INTERNAL ROUTE ********* LENTEGEUR STATION BUS TERMINUS, LAVENDER ROAD, MERRYDALE ROAD, SNAPDRAGON ROAD, EISLEBEN ROAD, EROS WAY, MITCHELL AVENUE, MORGENSTER ROAD, WESTGATE MALL, MORGENSTER ROAD, DAGBREEK STREET, PARK ROAD, THE CEDARS, WELTEVREDEN, SPINE ROAD, CARAVELLE ROAD, MERRYDALE ROAD, SPINE ROAD, KATDORING STREET 6TH AVENUE 7TH AVENUE, TOWN CENTRE TERMINUS AND RETURN. H) STRANDFONTEIN - BUCK ROAD TERMINUS FROM STRANDFONTEIN (SUBURB OF MITCHELLS PLAIN) VIA STRANDFONTEIN ROAD,

FIFTH AVENUE TO BUCK ROAD TERMINUS AND RETURN. I) STRANDFONTEIN - HANOVER PARK TERMINUS FROM STRANDFONTEIN (SUBURB OF MITCHELLS PLAIN) VIA STRANDFONTEIN ROAD, WETTON CIRCLE, LANSDOWNE ROAD TO HANOVER PARK TERMINUS AND RETURN TO STRANDFONTEIN. J) STRANDFONTEIN - MUIZENBERG ***** FROM STRANDFONTEIN (SUBURB OF MITCHELLS PLAIN) VIA BADEN POWELL DRIVE, ROYAL ROAD, BEACH ROAD TO ATLANTIC ROAD TERMINUS, MUIZENBERG AND RETURN VIA THE SAME ROUTE. K) MITCHELLS PLAIN - ATHLONE INDUSTRIA FROM MITCHELLS PLAIN (TOWN CENTRE) VIA WELTEVREDEN ROAD, LANSDOWNE ROAD, VANGUARD DRIVE, NEW TURFHALL ROAD, DAVID STREET, NOLL STREET, ANGELA STREET AND CLAUDE STREET TO ATHLONE INDUSTRIA AND RETURN VIA THE SAME ROUTE. THE FOLLOWING CONDITIONS ARE IMPOSED ON THIS OPERATING LICENCE IN RESPECT OF SCHEDULED BUS SERVICES. THE OPERATING LICENCE IS ISSUED FOR A PERIOD OF FIVE YEARS OR UNTIL THE CURRENT INTERIM CONTRACT IS REPLACED BY A NEGOTIATED CONTRACT (ENTERED INTO BETWEEN THE CITY OF CAPE TOWN AND THE GOLDEN ARROW BUS SERVICES) AS CONTEMPLATED IN SECTION 41 OF THE NATIONAL LAND TRANSPORT ACT (ACT 5 OF 2009), WHICHEVER OCCURS FIRST. WHERE THE INTERIM CONTRACT BETWEEN THE PROVINCIAL GOVERNMENT AND THE OPERATING LICENCE HOLDER (INCLUDING ALL ADDENDUMS TO THIS CONTRACT) IS TERMINATED, THE OPERATING LICENCE WILL BE CANCELLED SUMMARILY. WHERE THE INTERIM CONTRACT IS AMENDED SO AS TO CHANGE THE AUTHORITY CONVEYED BY THE OPERATING LICENCE, OR TO EXTEND THE DURATION OF THE CONTRACT, THE PROVINCIAL REGULATORY ENTITY MUST AMEND THE OPERATING LICENCE ACCORDINGLY. THE SERVICE TO WHICH THE OPERATING LICENCE RELATES MUST BE PROVIDED IN ACCORDANCE WITH THE VEHICLE OPERATOR AGREEMENT ENTERED INTO BETWEEN THE PROVINCIAL GOVERNMENT AND THE OPERATING LICENCE HOLDER. CHARTER SERVICE ******** 1.FROM POINTS WITHIN A RADIUS OF 20 KM FROM THE OPERATOR'S PLACE OF BUSINESS AT CHRISTOPHER STARK ROAD, ATLANTIS TO PLACES SITUATED WITHIN AN AREA WITH A RADIUS OF 240 KILOMETRES AND RETURN. 2.FROM POINTS WITHIN A RADIUS OF 67 KM FROM THE OPERATOR'S PLACE OF BUSINESS AT 103 BOFORS CIRCLE, EPPING INDUSTRIA TO PLACES SITUATED WITHIN AN AREA WITH A RADIUS OF 240 KILOMETRES AND RETURN. 3. FROM POINTS WITHIN THE MAGISTERIAL DISTRICTS OF BELLVILLE, CAPE TOWN, SIMONSTOWN, WYNBERG, GOODWOOD, KUILS RIVER AND BRACKENFELL TO PLACES SITUATED WITHIN AN AREA WITH A RADIUS OF 240 KILOMETRES AND RETURN 4. FROM POINTS WITHIN A RADIUS OF 20KM FROM MAMRE TO PLACES SITUATED WITHIN AN AREA WITH A RADIUS OF 240 KILOMETRES AND RETURN. CONVEYANCE BY TENDER OR CONTRACT: CONVEYANCE UNDERTAKEN AS AND WHEN REQUIRED - THE CONVEYANCE BY CONTRACT OR AGREEMENT WITH ANY INDUSTRIAL OR COMMERCIAL CONCERN ON THE FOLLOWING ROUTES:

(A) WITHIN THE MAGISTERIAL DISTRICT OF THE CAPE, BELLVILLE, WYNBERG,

GOODWOOD, KUILS RIVER AND SIMONSTOWN OF THE EMPLOYEES IN THE EMPLOY OF SUCH CONCERN BETWEEN RESIDENTIAL AREA AND PLACE OF EMPLOYMENT WITHIN THE MAGISTERIAL DISTRICTS OF THE CAPE, BELLVILLE, WYNBERG, GOODWOOD, KUILS RIVER AND SIMONSTOWN ALONG ANY EXISTING BUS ROUTE OPERATED BY THE HOLDER OR ALONG ANY COMBINATION OF SUCH ROUTES WITH A DEVIATION FROM OR TO POINTS SITUATED ON EXISTING BUS ROUTES TO OR FROM POINTS SITUATED WITHIN A RADIUS OF 3 KM FROM SUCH ROUTES AND RETURN. TIMETABLE: AS AND WHEN REQUIRED. SCALE OF CHARGES: AS CONTRACTED (B) PERSONS ATTENDING SOCIAL FUNCTIONS OR OTHER PLACES OF AMUSEMENT OR SIGHTSEEING TOURS TO PLACES OF INTEREST OR ATTENDING PICNICS AND SPORTS. FROM ANY PLACE SITUATED NOT MORE THAN 2KM FROM ANY OTHER PLACE SITUATED NOT MORE THAN 2 KM FROM AN EXISTING AUTHORISED ROUTE OF THE HOLDER. (C) PERSONS ATTENDING HOSPITALS OR CLINICS FOR THE PURPOSE OF RECEIVING MEDICAL TREATMENT OR UNDERGOING MEDICAL EXAMINATIONS FROM ANY PLACE SITUATED NOT MORE THAN 2 KM FROM ANY EXISTING AUTHORISED ROUTE OR THE HOLDER TO HOSPITALS OR CLINICS SITUATED NOT MORE THAN 2KM FROM AN EXISTING AUTHORISED ROUTE OF THE HOLDER AND RETURN. GENERIC CONDITIONS IMPOSED ON THIS OPERATING LICENCE IN TERMS OF SECTION 57(5) OF THE NLTA 5/2009: A).THAT THE SERVICE AUTHORIZED BY THE OPERATING LICENCE IS PROVIDED WITH Α VEHICLE THAT IS AT ALL TIMES COMPLIANT WITH THE CONDITIONS OF THE NATIONAL. ROAD TRAFFIC ACT (93 OF 1996) AND THE NATIONAL LAND TRANSPORT ACT (ACT 5 OF 2009). B).THAT THE SERVICE AUTHORIZED BY THE OPERATING LICENCES IS AT ALL TIMES PROVIDED IN A MANNER THAT IS SAFE FOR PASSENGERS AND THAT PASSENGERS ARE AT ALL TIMES TREATED WITH RESPECT AND DIGNITY. C).THAT THE OPERATING LICENCE ONLY BE USED IN RESPECT OF THE VEHICLE SPECIFIED THEREIN. D).THE OPERATOR MUST ENSURE THAT THE DRIVER OF THE VEHICLE SPECIFIED IN THE OPERATING LICENCE IS PROPERLY LICENCED AND HOLD THE REQUIRED PROFESSIONAL DRIVING PERMIT (PRDP). E). THAT THE OPERATOR AND HIS OR HER AUTHORISED EMPLOYEES ALWAYS MAINTAIN GOOD RELATIONS WITH THE GOVERNMENT DEPARTMENTS. F). THE OPERATOR OR HIS OR HER AUTHORISED EMPLOYEES MAY NOT THREATEN OR INTIMIDATE ANY PERSON OR FELLOW OPERATORS. G).WHERE THE OPERATOR OR HIS OR HER AUTHORISED EMPLOYEES IS INVOLVED IN VIOLENT CONFRONTATIONS, THE OPERATING LICENCE WILL BE SUMMARILY CANCELLED USING THE PROVISIONS OF SECTION 79 OF THE NLTA. H).THE OPERATOR AND HIS OR HER AUTHORISED EMPLOYEES MAY NOT DISRUPT ANY GOVERNMENT MEETINGS. I).THE VEHICLE SPECIFIED IN THIS OPERATING LICENCE IS REGISTERED IN THE NAME OF THE OPERATING LICENCE HOLDER J).A DUPLICATE ORIGINAL OPERATING LICENCE MARKED "FOR THE FILE" HAS BEEN ISSUED FOR THE SAME VEHICLE. THE SERIAL NUMBER OF THIS FACE VALUE DOCUMENT IS 3440602. THIS DUPLICATE DOCUMENT MUST BE KEPT IN A SAFE PLACE BY THE

OPERATOR (NOT IN THE VEHICLE) AND CANNOT BE USED TO PROVIDE ANY FORM OF PUBLIC TRANSPORT SERVICE. K.WHERE THE ORIGINAL OPERATING LICENCE "MARKED FOR THE VEHICLE" IS LOST OR DAMAGED, THE HOLDER MUST IMMEDIATELY APPLY FOR A DUPLICATE OPERATING LICENCE. THE DUPLICATE ORIGINAL OPERATING LICENCE MARKED "FOR THE FILE" MAY HOWEVER BE USED BY THE OPERATOR DURING COURT CASES TO SHOW THAT THE VEHICLE IS LINKED TO A VALID OPERATING LICENCE. L).WHERE THE DUPLICATE ORIGINAL OPERATING LICENCE MARKED "FOR THE FILE" TS USED TO PROVIDE A PUBLIC TRANSPORT SERVICE WITH A VEHICLE NOT SPECIFIED THEREIN (DIFFERENT REGISTRATION, CHASSIS OR ENGINE NUMBER), THE OPERATING LICENCE WILL BE SUMMARILY WITHDRAWN USING THE PROVISIONS OF SECTION 79 OF THE NATIONAL LAND TRANSPORT ACT (ACT NO.5 OF 2009). IN SUCH CASES, THE OPERATOR WILL HAVE TO SURRENDER BOTH ORIGINAL OPERATING LICENCES AS WELL AS DISTINGUISHING MARKS RELATING TO THE SERVICE. OP.8246956. (2) G.A.B.S. (PTY) LTD ID NO 920123407. (3) DISTRICT: GANYESA. POSTAL ADDRESS: P.O. BOX 1795, CAPE TOWN, 8000. (4) NEW APPLICATION. (5) 1 X 91 PASSENGERS. (6) THE CONVEYANCE OF PERSONS ON A PARTICULAR BUS ROUTE. (7) AUTHORITY: BUS ROUTES: ******** PASSENGERS AND THEIR PERSONAL EFFECTS, LUGGAGE AND PARCELS WITHIN THE MAGISTERIAL DISTRICTS OF THE CAPE, WYNBERG, BELLVILLE, SIMONSTOWN, GOODWOOD AND KUILSRIVER AND PASSENGERS AND THEIR PERSONAL EFFECTS, LUGGAGE AND PARCELS OVER THE FOLLOWING ROUTES CITY - BLOUBERG - MELKBOSSTRAND - FROM RIEBEECK STREET, ADDERLEY STREET, HEERENGRACHT, HERTZOG BOULEVARD, PIROW STREET, NATIONAL ROAD, MARINE DRIVE, PAARDEN ISLAND ROAD, CARLISLE STREET, NEPTUNE STREET, SERVICE ROAD, SECTION STREET, KOEBERG ROAD TO KILLARNEY, THEN BLOUBERG MAIN ROAD, OTTO DU PLESSIS DRIVE, SIR DAVID BAIRD DRIVE, BLOUBERG, THEN ALONG SIR BAIRD DRIVE, OTTO DU PLESSIS DRIVE, 11TH AVENUE (MELKBOSSTRAND), MOSTERT STREET, TO TERMINUS ΤN 6TH AVENUE: RETURNING VIA 6TH AVENUE, OTTO DU PLESSIS DRIVE, THEN SAME ROUTE AS FAR AS HEERENGRACHT, HANS STRIJDOM AVENUE, LONG STREET TO RIEBEECK STREET. SCOTTSDENE (KRAAIFONTEIN) - HOCROFT FARM - DURBANVILLE FROM SCOTTSDENE (KRAAIFONTEIN) ALONG THE OLD PAARL ROAD LEFT INTO AND ALONG THE FISANTEKRAAL - AGTER PAARL ROAD THEN LEFT INTO AND ALONG THE MALMESBURY - DURBANVILLE ROAD TO A TERMINAL POINT IN DURBANVILLE. RETURN VIA THE SAME ROUTE. BELLVILLE STATION - KRAAIFONTEIN - SCOTTSDENE AND DE NOVO FROM BLANCKENBERG STREET AND/OR CHARL MALAN STREET ALONG RAILWAY STREET,

WILSHAMER STREET, CHARL MALAN STREET, DURBAN STREET, VOORTREKKER ROAD, OLD PAARL ROAD, AS FAR AS DE NOVO - RETURNING VIA OLD PAARL ROAD, VOORTREKKER ROAD, DURBAN STREET, RAILWAY STREET, BLANCKENBERG STREET AND WILSHAMMER STREET TO CHARL MALAN STREET. BELLVILLE STATION - BLACKHEATH - LAYMORE FARM FROM BELLVILLE STATION, VIA SOUTH STREET, BLANCKENBERG STREET, WILSHAMMER STREET, CHARL MALAN STREET, VOORTREKKER ROAD, STRAND ROAD, STATION ROAD ΤO KUILS RIVER STATION, RETURNING TO STRAND ROAD AND CONTINUING AS FAR AS: A. JUNCTION OF WIMBLEDON ROAD, THEN ALONG WIMBLEDON ROAD TO B.M.C. MOTOR COMPANY WORKS, RETURNING VIA SAME ROUTE TO BELLVILLE STATION. B. LAYMORE FARM, RETURNING VIA SAME ROUTE TO BELLVILLE STATION. EERSTE RIVER - KLEINVLEI FROM EERSTE RIVER STATION VIA THE STRAND ROAD THEN ALONG KLEINVLEI STREET AND KEEROM STREET TO A POINT AT THE END OF THE EXISTING KEEROM STREET NEAR ITS INTERSECTION WITH PROTEA AVENUE. RETURN VIA THE SAME ROUTE TO EERSTE RIVER STATION. MOWBRAY - CALTEX REFINERY - POTSDAM ********************************** FROM MOWBRAY VIA DURBAN ROAD, KLIPFONTEIN ROAD, ATHLONE, KLIPFONTEIN ROAD, VANGUARD DRIVE, GUNNERS CIRCLE, VANGUARD DRIVE AND BOUNDARY ROAD AND MALMESBURY NATIONAL ROAD (N7), TO CALTEX (AFRICA) LIMITED REFINERY AND POTSDAM. KILLARNEY - NUCLEAR POWER STATION AT DUINEFONTEIN FROM THE CAMBRIDGE HOTEL, MILNERTON VIA KOEBERG ROAD TO KILLARNEY THEN VTA BLOUBERG MAIN ROAD, OTTO DU PLESSIS DRIVE, SIR DAVID BAIRD DRIVE, BLOUBERG THEN ALONG SIR DAVID BAIRD DRIVE, OTTO DU PLESSIS DRIVE, 11TH AVENUE (MELKBOSSTRAND) MOSTERT STREET AS FAR AS MELKBOSSTRAND TERMINUS IN 6TH AVENUE THEN ALONG THE DUINEFONTEIN ROAD AS FAR AS THE NUCLEAR POWER STATION AT DUINEFONTEIN. RETURN VIA THE SAME ROUTE. HANOVER PARK - FIRGROVE (DIRECT) ***** FROM FIRGROVE STATION ROAD, INTO VOORTREKKER ROAD PASS FAURE STATION, LEFT INTO THE STELLENBOSCH NATIONAL ROAD, RIGHT INTO OLD STRAND ROAD, LEFT INTO THE KUILS RIVER NATIONAL ROAD, RIGHT INTO THE SWARTKLIP ROAD, OVER THE RAILWAY CROSSING TO CROSSROADS AT PHILIPPI. ALONG LANSDOWNE ROAD INTO HANOVER PARK AVENUE, SURRAN ROAD, STONELANDS ROAD, LONSTON ROAD, TO A TERMINAL POINT IN LANSPORT ROAD, HANOVER PARK TERMINUS. RETURN VIA THE SAME ROUTE. FIRGROVE - HANOVER PARK (VIA COAST ROAD) ****** FROM FIRGROVE STATION VIA OLD STRAND ROAD LEFT INTO AND ALONG STELLENBOSCH ROAD OVER NATIONAL ROAD (N2) BRIDGE INTO THE COASTAL ROAD (BADEN POWELL DRIVE) RIGHT INTO AND ALONG SWARTKLIP ROAD LEFT INTO LANSDOWNE ROAD RIGHT INTO HEIN ROAD LEFT INTO LANSDOWNE ROAD AS FAR AS HANOVER PARK TERMINUS. RETURN VIA THE SAME ROUTE.

DASSENBERG - KILLARNEY **************** FROM DASSENBERG - SIDING AND CHATSWORTH ALONG THE LOCAL ROAD TO ITS INTERSECTION WITH CAPE TOWN/MALMESBURY NATIONAL ROAD (N7) ALONG THE NATIONAL ROAD TO ITS INTERSECTION WITHIN THE ROAD LEADING TO POTSDAM. THROUGH POTSDAM TO AN INTERCHANGE POINT AT KILLARNEY. RETURN VIA SAME ROUTE. KILLARNEY - HANOVER PARK ****** FROM KILLARNEY VIA KOEBERG ROAD, PLATTERKLOOF ROAD, MALMESBURY NATIONAL ROAD (N7), VANGUARD DRIVE, HEIN ROAD AND LANSDOWNE ROAD TO HANOVER PARK TERMINUS. RETURN VIA SAME ROUTE. DASSENBERG SIDING - CAPE TOWN VIA NATIONAL ROAD ***** FROM DASSENBERG SIDING VIA CHATSWORTH AND GROENRIVIER ONTO AND ALONG THE NATIONAL ROAD (N7), KOEBERG ROAD, VOORTREKKER ROAD, ALBERT ROAD, RUSSEL STREET, SIR LOWRY ROAD, PIROW STREET OVER PIROW BRIDGE TO TERMINAL POINT ON THE CAPE TOWN GOLDEN ACRE. RETURN VIA THE SAME ROUTE, SUBJECT TO THE CONDITION THAT ON THE FORWARD JOURNEY TO CAPE TOWN NO PASSENGERS BE PICKED UP ALONG THE NATIONAL ROAD (N7) AND ON THE RETURN JOURNEY FROM CAPE TOWN NO PASSENGERS BE SET DOWN ALONG THE NATIONAL ROAD (N7). MALMESBURY ROUTE DESCRIPTION: ***** A) MALMESBURY VIA ABBOTSDALE/KILLARNEY - CAPE TOWN DEPART MALMESBURY TERMINUS IN ZAMIA STREET, LEFT JAKARANDA, LEFT UNKNOWN STREET, LEFT IRIS, RIGHT GARDENIA, RIGHT HANEKOM, LEFT LEEUBEKKIE, LEFT HIVICUS, RIGHT GARDENIA, LEFT FRAISIA, LEFT ACRELAAN, RIGHT JAKARANDA, RIGHT ACACIA, LEFT DISIA, RIGHT ABBOTSDALE ROAD, LEFT N7, RIGHT POTSDAM, KOEBERG ROAD, (VIA KILLARNEY) KOEBERG ROAD, RIGHT VOORTREKKER ROAD, RIGHT AROUND SALT RIVER TRAFFIC CIRCLE INTO ALBERT ROAD, NEWMARKET ROAD, STRAND STREET EXT., LEFT BUITEKANT STREET TO CAPE TOWN, GOLDEN ACRE. B) CAPE TOWN - MALOMESBURY VIA KILLARNEY/ABBOTSDALE DEPART FROM CAPE GOLDEN ACRE, TO BUITEKANT STREET RIGHT STRAND STREET EXT. NEWMARKET ROAD, ALBERT ROAD, INTO SALT RIVER TRAFFIC CIRCLE ARUND LEFT VOORTREKKER ROAD, LEFT KOEBERG ROAD (VIA KILLARNEY) KOEBERG ROAD, POTSDAM, LEFT N7 RIGHT ABBOTDALE ROAD, LEFT DISIA, RIGHT ACACIA, LEFT JAKARANDA, LEFT ACRELAAN RIGHT FRAISIA RIGHT GARDENIA LEFT HIVICUS, RIGHT LEEUBEKKIE RIGHT HANEKOM LEFT GARDENIA, LEFT IRIS, RIGHT UNKNOWN STREET, RIGHT JAKARANDA, RIGHT ZAMIA STREET, TO MALMESBURY TERM. C) CAPE TOWN - WESBANK (MALMESBURY) VIA KILLARNEY/ABBOTSDALE DEPART FROM CAPE TOWN TO BUITEKANT STREET RIGHT, RIGHT STRAND STREET EXT. NEWMARKET ROAD, ALBERT ROAD, INTO SALT RIVER TRAFFIC CIRCLE AROUND LEFT VOORTREKKER ROAD, LEFT KOEBERG (VIA KILLARNEY) KOEBERG ROAD, POTSDAM, LEFT N7 RIGHT ABBOTSDALE ROAD, LEFT DISIA, RIGHT ACACIA, LEFT JAKARANDA, LEFT ACRELAAN, RIGHT FRAISIA, RIGHT GARDENIA, LEFT HIVICUS, RIGHT LEEUBEKKIE, RIGHT HANEKOM, LEFT GARDENIA, LEFT IRIS, RIGHT UNKNOWN STREET, RIGHT JAKARANDA, RIGHT ZAMIA STREET, IN VIA MALMESBURY TERM VIA IRIS ROAD, ALPHA,

RIGHT MYRTLE ROAD, RIGHT THEN WESTBANK PARKING AREA. D) WESBANK (MALMESBURY) - CAPE TOWN VIA ABBOTSDALE/KILLARNEY DEPART FROM WESBANK PARKING AREA, THEN LEFT MYRTLE ROAD, RIGHT ALPHA, TRTS ROAD VIA MALMESBURY TERMINUS IN ZAMIA STREET, LEFT JAKARANDA, LEFT UNKNOWN STREET, LEFT IRIS, RIGHT GARDENIA, RIGHT HANEKOM, LEFT LEEUBEKKIE, LEFT HIVICUS, RIGHT GARDENIA, LEFT FRAISIA, LEFT ACRELAAN, RIGHT JAKARANDA, RIGHT ACACIA, LEFT DISIA, RIGHT ABBOTSDALE ROAD, LEFT N7, RIGHT POTSDAM, KOEBERG ROAD, (VIA KILLLARNEY) KOEBERG ROAD, RIGHT VOORTREKKER ROAD, RIGHT AROUND SALT RIVER TRAFFIC CIRCLE INTO ALBERT ROAD, NEWMARKET ROAD, STRAND STREET EXT., LEFT BUITEKANT STREET TO CAPE TOWN GOLDEN ACRE. E) MALMESBURY - A.D.E. VIA ABBOTSDALE/KALBASKRAAL/ATLANTIS IND DEPART MALMESBURY TERMINUS IN ZAMIA STREET, LEFT JAKARANDA, LEFT UNKNOWN STREET, LEFT IRIS, RIGHT GARDENIA, RIGHT HANEKOM, LEFT LEEUBEKKIE, LEFT HIVICUS, RIGHT GARDENIA, LEFT FRAISIA, LEFT ACRELAAN, RIGHT JAKARANDA, RIGHT ACACIA, LEFT DISIA, RIGHT ABBOTSDALE ROAD, LEFT N7, LEFT INTO KALBASKRAAL ROAD, THEN RETURN VIA KALBASKRAAL ROAD TOWARDS N7, THEN TURN LEFT ONTO N7, RIGHT KLEIN DASSENBERG DRIVE, RIGHT MELKBOS (ATLANTIS IND), LEFT CHRISTOPHER STARKE, THEN ACROSS CHAREL UYS INTO CHRISTOPHER STARKE, LEFT JOHN VAN NIEKERK, THEN OVER CHAREL UYS INTO JOHAN VAN NIEKERK, THEN RIGHT NEIL HARE, RIGHT CHARLES PIERS, RIGHT VIA WILLIAM GOURLAY TO A.D.E. F) A.D.E. MALMESBURY VIA ATLANTIS IND/KALBASKRAAL/ABBOTSDALE DEPART FROM A.D.E. TO GOURLAY WILLIAM VIA LEFT CHARLES PIERS, LEFT NEIL HARE, THEN LEFT JOHN VAN NIEKERK, INTO CHAREL UYS, THEN OVER JOHAN VAN NIEKERK, CHRISTOPHER STARKE, INTO CHAREL UYS, THEN CHRISTOPHER STARKE, RIGHT (ATLANTIS IND) MELKBOS LEFT KLEIN DASSENBERG DRIVE, LEFT N7 ONTO TURN RIGHT N7 RIGHT TOWARDS KALBASKRAAL ROAD, VIA THEN RETURN RIGHT ABBOTSDALE ROAD, LEFT DISIA, RIGHT ACACIA, LEFT JAKARANDA, LEFT ACRELAAN, RIGHT FRAISIA, RIGHT GARDENIA, LEFT HIVICUS, RIGHT LEEUBEKKIE RIGHT HANEKOM, LEFT GARDENIA, LEFT IRIS, RIGHT UNKNOWN STREET, JAKARANDA, RIGHT ZAMIA STREET, TO MALMESBURY TERM. G) MALMESBURY VIA ABBOTSDALE/KALBASKRAAL/KILLARNEY - CAPE TOWN DEPART MALMESBURY TERMINUS IN ZAMIA STREET, LEFT JAKARANDA, LEFT UNKNOWN STREET, LEFT IRIS, RIGHT GARDENIA, RIGHT HANEKOM, GARDENIA, RIGHT HANEKOM, LEFT LEEUBEKKIE, LEFT HIVICUS, RIGHT GARDENIA, LEFT FRAISIA, LEFT ACRELAAN, RIGHT JAKARANDA, RIGHT ACACIA, LEFT DISIA, RIGHT ABBOTSDALE ROAD, LEFT Ν7, RIGHT POTSDAM, KOEBERG ROAD, (VIA KILLARNEY) KOEBERG ROAD, RIGHT VOORTREKKER ROAD, RIGHT AROUND SALT RIVER TRAFFIC CIRCLE INTO ALBERT ROAD, NEWMARKET ROAD, STRAND STREET EXT., LEFT BUITEKANT STREET TO CAPE TOWN GOLDEN ACRE. H) CAPE TOWN - MALMESBURY VIA KILLARNEY / KALBASKRAAL / ABBOTSDALE DEPART FROM CAPE TOWN GOLDEN ACRE TO BUITEKANT STREET, RIGHT STRAND STREET, EXT NEWMARKET ROAD, ALBERT ROAD, INTO SALT RIVER TRAFFIC CIRCLE AROUND LEFT

VOORTREKKER ROAD, LEFT KOEBERG ROAD, (VIA KILLARNEY) KOEBERG ROAD, POTSDAM LEFT N7 RIGHT ABBOTSDALE ROAD, LEFT DISIA LEFT JARKANDA, RIGHT ACRELAAN, RIGHT FRAISIA, RIGHT GARDENIA LEFT HIVICUS, RIGHT LEEUBEKKIE, RIGHT HANEKOM, LEFT GARDENIA, LEFT IRIS RIGHT UNKNOWN STREET, RIGHT JAKARANDA, RIGHT ZAMIA STREET, TO MALMESBURY TERM. I) MALMESBURY - PHILIDELHIA DEPART MALMESBURY TERMINUS VIA MALMESBURY MAIN ROAD, LEFT OLD MAMRE/DARLING ROAD, LEFT PHILAPDELPHIA ROAD TO PHILADELPHIA TERMINUS. J) PHILADELPHIA - MALMESBURY ****** DEPART FROM RIGHT PHILAPDELPHIA ROAD TO PHILADELPHIA TERMINUS, RIGHT OLD MAMRE/DARLING ROAD, MALMESBURY TERMINUS VIA MALMESBURY MAIN ROAD. K) MALMESBURY - DASSENBERG VIA ABBOTSDALE/KALBASKRAAL DEPART MALMESBURY TERMINUS IN ZAMIA STREET, LEFT JAKARANDA, LEFT UNKNOWN STREET, LEFT IRIS, RIGHT GARDENIA, RIGHT HANEKOM, LEFT LEEUBEKKIE, LEFT HIVICUS, RIGHT GARDENIA, LEFT FRAISIA, LEFT ACRELAAN, RIGHT JAKARANDA, RIGHT ACACIA, LEFT DISIA, RIGHT ABBOTSDALE ROAD, RIGHT N7 LEFT DASSENBERG MAIN ROAD TO DASSENBERG TERMINUS L) DASSENBERG - MALMESBURY DEPART FROM DASSENBERG TERM TO DASSEBERG MAIN ROAD, RIGHT DARLING ROAD/OLD MAMRE INTO MALMESBURY ROAD, VIA MALMESBURY. M) MALMESBURY - DASSENBERG ***** DEPART MALMESBURY TERMINUS VIA MALMESBURY ROAD LEFT INTO OLD MAMRE/DARLING ROAD, LEFT DASSENBERG MAIN ROAD TO DASSENBERG TERMINUS. N) CHATSWORTH VIA DASSENBERG - MALMESBURY DEPART CHATSWORTH TERMINUS IN QUEENS ROAD, LEFT HUDSONSEN ROAD, RIGHT 1ST AVENUE, LEFT MALMESBURY ROAD, RIGHT LINKS, RIGHT MOUNTVIEW ROAD, RIGHT 2NDAVENUE, LEFT ABBOT STREET, RIGHT 5TH AVENUE INTO CHATSWORTH MAIN ROAD, LEFT DASSENBERG MAIN ROAD, LEFT N7, VIA MALMESBURY ROAD TO MALMESBURY TERMINUS. O) MALMESBURY - CHATSWORTH VIA DASSENBERG DEPART FROM MALMESBURY TERMINUS TO MALMESBURY ROAD VIA N7 RIGHT DASSENBERG MAIN ROAD, RIGHT CHARTWORTH MAIN ROAD, INTO 5TH AVENUE, LEFT ABBOT STREET, RIGHT 2ND AVENUE LEFT MOUNTVIEW ROAD LEFT LINKS, LEFT MALMESBURY ROAD, RIGHT 1ST AVENUE, LEFT HUDSONSEN ROAD, RIGHT QUEENS ROAD, IN CHATWORTH TERM. P) DARLING - MALMESBURY ******************* DEPART DARLING TERMINUS IN 17TH AVENUE, LEFT DURBAN ROAD, LEFT CALEDON, RIGHT CHURCH STREET, LEFT INTO OLD MAMRE/DARLING STREET, LEFT MALMESBURY ROAD TO TERMINUS. Q) MALMESBURY - DARLING DEPART FROM TERMINUS TO MALMESBURY RIGHT DARLING/OLD MAMRE INTO RIGHT

CHURCH STREET LEFT CALEDON, RIGHT DURBAN ROAD, RIGHT 17TH AVENUE DARLING TERMINUS. MALMESBURY - CAPE TOWN ***************** NOT MORE THAN 15 RESIDENTS OF MALMESBURY AND KALBASKRAAL AND RESIDENTS OF MALMESBURY, ABBOTSDALE, KALBASKRAAL AND VAN SCHOORSDRIF - EMPLOYED OR AT SCHOOL IN CAPE TOWN AND VICINITY - BETWEEN WESBANK, MALMESBURY AND THE STATION DECK, CAPE TOWN VIA - THE SAME ROUTE. ABBOTSDALE - CAPE TOWN ***** FROM MALMESBURY ALONG NATIONAL ROAD, AS FAR AS ROAD LEADING TO ABBOTSDALE, THEN THROUGH ABBOTSDALE AND KALBASKRAAL BACK INTO AND ALONG THE NATIONAL ROAD, TYGERVALLEY ROAD, KOEBERG ROAD, THROUGH MILNERTON AND BROOKLYN INTO MAITLAND THEN VIA VOORTREKKER ROAD, ALBERT ROAD, RUSSEL STREET, SIR LOWRY ROAD AND PIROW STREET, TO TERMINAL POINT ON THE CAPE TOWN STATION DECK. RETURNING VIA THE SAME ROUTE AS FAR AS THE TERMINAL POINT IN ABBOTSDALE, THEN BACK ONTO AND ALONG THE OLD CAPE TOWN/MALMESBURY ROAD INTO MALMESBURY. PHILADELPHIA - CAPE TOWN ***** **** FROM MALMESBURY ALONG THE OLD MALMESBURY/CAPE TOWN ROAD AS FAR AS THE ROAD LEADING INTO ABBOTSDALE - RETURNING TO MALMESBURY VIA THE SAME ROUTE AND THEN VIA NATIONAL ROAD, THROUGH PHILADELPHIA TO VAN SCHOORSDRIFT, THEN VIA STEELWATER AND KALKFONTEIN, BACK ONTO AND ALONG THE NATIONAL ROAD AND KOEBERG ROAD, THROUGH MILNERTON INTO MAITLAND, THEN VIA VOORTREKKER ROAD, ALBERT ROAD, RUSSEL STREET, SIR LOWRY ROAD AND PIROW STREET TO TERMINAL POINT ON THE CAPE TOWN STATION DECK. RETURNING VIA THE SAME ROUTE AS FAR AS THE TERMINAL POINT IN ABBOTSDALE THEN BACK ONTO AND ALONG THE NATIONAL road INTO MALMESBURY. KALBASKRAAL - CAPE TOWN ***** FROM MALMESBURY ALONG OLD MALMESBURY/CAPE TOWN ROAD INTO ABBOTSDALE THEN RETURNING TO AND ALONG SAME ROAD THROUGH KALBASKRAAL ONTO AND ALONG THE NATIONAL ROAD, TIGERVALLEY ROAD AND KOEBERG ROAD, THROUGH MILNERTON INTO MAITLAND THEN VIA VOORTREKKER ROAD, ALBERT ROAD, RUSSEL STREET, SIR LOWRY ROAD, PIROW STREET TO TERMINAL POINT ON THE CAPE TOWN STATION DECK. RETURNING VIA THE SAME ROUTE. MALMESBURY - CAPE TOWN (NATIONAL ROAD) FROM MALMESBURY ALONG NATIONAL ROAD AND KOEBERG ROAD, THROUGH MILNERTON INTO MAITLAND THEN VIA VOORTREKKER ROAD, ALBERT ROAD, RUSSEL STREET, SIR LOWRY ROAD, PIROW STREET TO TERMINAL POINT ON THE CAPE TOWN STATION DECK. RETURN VIA THE SAME ROUTE. MAMRE - CAPE TOWN (VIA PELLA) -FROM MAMRE VIA MAMRE LOCAL ROAD, DARLING ROAD AND MISSION ROAD TO PELLA, BACK ONTO AND ALONG THE DARLING ROAD AND CAPE TOWN/MALMESBURY NATIONAL ROAD, ALONG NATIONAL ROAD AND KOEBERG ROAD THROUGH POTSDAM, KILLARNEY, MILNERTON AND BROOKLYN ONTO VOORTREKKER ROAD, NEWMARKET STREET, RUSSEL STREET, SIR LOWRY ROAD, PIROW STREET, OVER PIROW BRIDGE TO TERMINAL POINT ON CAPE TOWN STATION DECK. RETURN VIA THE SAME ROUTE.

MAMRE - CAPE TOWN VIA PELLA, PAARL/CAPE TOWN AND MALMESBURY/CAPE TOWN NATIONAL ROAD:

** FROM MAMRE VIA LOCAL ROAD, DARLING ROAD AND MISSION ROAD INTO PELLA, THEN VIA DARLING ROAD, MALMESBURY/CAPE TOWN NATIONAL ROAD, PAARL/CAPE TOWN NATIONAL ROAD, KOEBERG ROAD, VOORTREKKER ROAD, ALBERT ROAD, NEWMARKET STREET, RUSSEL STREET, SIR LOWRY ROAD, PIROW STREET OVER PIROW BRIDGE TO CAPE TOWN STATION DECK. RETURN VIA THE SAME ROUTE. MAMRE - CAPE TOWN (VIA MELKBOSSTRAND) ******************************** FROM MAMRE VIA MAMRE LOCAL ROAD AND DARLING ROAD TO ITS INTERSECTION WITH CAPE TOWN/DARLING ROAD, ALONG MELKBOSSTRAND/DARLING ROAD TO MELKBOSSTRAND, THEN ALONG THE COAST ROAD TO BLOUBERGSTRAND, THEN VIA KILLARNEY, MILNERTON AND BROOKLYN ONTO VOORTREKKER ROAD AT MAITLAND, CONTINUING ALONG VOORTREKKER ROAD, ALBERT ROAD, NEWMARKET STREET, RUSSEL STREET, SIR LOWRY ROAD, PIROW STREET OVER PIROW BRIDGE TO TERMINAL POINT ON THE CAPE TOWN STATION DECK. RETURN VIA THE SAME ROUTE. MAMRE - CAPE TOWN (VIA DASSENBERG, CHATSWORTH AND ADDERLEY ROAD) FROM MAMRE VIA SAXONWORLD, CHATSWORTH AND DASSENBERG ONTO NATIONAL ROAD, THEN VIA PHILADELPHIA, ADDERLEY ROAD, DURBANVILLE, BELLVILLE, VOORTREKKER ROAD, ALBERT ROAD, NEWMARKET STREET, RUSSEL STREET, SIR LOWRY ROAD, PIROW STREET OVER PIROW BRIDGE TO TERMINAL POINT ON THE CAPE TOWN STATION DECK. RETURN VIA THE SAME ROUTE. DARLING - MAMRE - CAPE TOWN (VIA PAARDEN EILAND) FROM TERMINAL POINT AT THE ENTRANCE TO THE TOWNSHIP AT DARLING, THROUGH MAMRE ALONG DARLING ROAD TO ITS JUNCTION WITH THE MALMESBURY/CAPE TOWN NATIONAL ROAD, THEN VIA POTSDAM, KILLARNEY, MILNERTON, KOEBERG ROAD, WYATT STREET (PAARDEN EILAND) SECTION STREET, MARINE DRIVE, TABLE BAY BOULEVARD (WOODSTOCK), LOWER CHURCH STREET, NEW MARKET STREET, RUSSEL STREET, SIR LOWRY ROAD, PIROW STREET, PIROW BRIDGE TO TERMINAL POINT ON CAPE TOWN STATION DECK. RETURN VIA THE SAME ROUTE. NYANGA/GUGULETU TO CALTEX REFINERY/POTSDAM FROM NYANGA TERMINUS VIA GUGULETU AND ROADS NY6 AND NY1 TO KLIPFONTEIN ROAD THEN VIA: (A) VANGUARD DRIVE (AND LANGA) AND GUNNERS CIRCLE; AND/OR (B) NYANGA WEST ROAD, BOUNDARY ROAD, VANGUARD DRIVE, MALMESBURY NATIONAL ROAD TO CALTEX (AFRICA) LIMITED REFINERY AND POTSDAM AND RETURN VIA THE SAME ROUTE. MFULENI TO KUILS RIVER STATION VIA BLACKHEATH STATION: ROUTE A:- FROM MFULENI TOWNSHIP VIA UNNAMED ACCESS ROAD. FROM TOWNSHIP, UNNAMED ROAD, UNNAMED ROAD, UNNAMED ROAD, UNNAMED ROAD, UNNAMED ROAD, UNNAMED ROAD, MAIN ROAD, CAMPAGNE STREET, FABRIEK STREET, UNNAMED ROAD, SAMMY ROAD, STATION ROAD. RETURN VIA THE SAME ROUTE. ROUTE B - MFULENI TO KUILS RIVER STATION VIA NOOIENSFONTEIN ROAD - FROM MFULENI TOWNSHIPS VIA UNNAMED ROAD. FROM TOWNSHIPS, UNNAMED ROAD, NOOIENSFONTEIN ROAD, RAILWAY BRIDGE, DE KUILERN STREET, MURRAY STREET, UNNAMED ROAD, SAMMY ROAD, STATION ROAD. RETURN VIA THE SAME ROUTE. ROUTE C: - MFULENI - NYANGA AND GUGULETU - FROM MFULENI VIA UNNAMED ROAD, THEN ALONG OLD STRAND - CAPE TOWN ROAD TO ITS JUNCTION WITH NATIONAL ROAD N2 AT SWARTKLIP JUNCTION. THEN VIA NATIONAL ROAD N2 AS FAR AS BORCHARDS QUARRY ROAD. THEN ALONG BORCHARDS QUARRY ROAD, NY108, OWEN DRIVE, MILLERS

STREET, ZWELITSHA DRIVE, SITHANDATU AVENUE, TERMINUS STREET, NY78, NY1, NY109 TO TERMINUS AT HEIDEVELD STATION. RETURN JOURNEY VIA THE SAME ROUTE. ROUTE D - MFULENI - FAURE - FROM MFULENI VIA UNNAMED ROAD THEN ALONG OLD CAPE TOWN - STRAND ROAD AS FAR AS FAURE. RETURN VIA THE SAME ROUTE. KHAYELITSHA - SOMERSET WEST ***** FROM KHAYELITSHA BUS TERMINUS VIA KHAYELITSHA, LINK ROAD TO SITE C (SITE SERVICE CAMP), THROUGH SITE C TO SWARTKLIP ROAD, RIGHT ONTO KUILS RIVER FREEWAY, ONTO N2 TOWARDS SOMERSET WEST, LEFT R44, RIGHT MAIN ROAD, RIGHT CHURCH STREET TO SOMERSET WEST BUS TERMINUS. RETURN OVER THE REVERSE OF THE ABOUT ROUTE. ATLANTIS ****** A) ATLANTIS - SAXONSEA (INTERNAL) FROM C/O STARKE AND C. UYS VIA C UYS, KERRIA STREET, GARDENIA STREET, OVER CHAREL UYS STREET INTO GARDENIA STREET, GROSVENORE, PALMER, MEERMIN, REYGERSDAL, CHAREL UYS, SAMPSON RIGHT AROUND WESFLEUR, ANNA LANE VIA GROSVENOR TO SAXONSEA TERMINUS AND RETURN. B) ATLANTIS - CNR HEIN AND KLIPFONTEIN ROAD, CAPE TOWN METROPOLITAN AREA ** DEPART SAXONSEA TERMINUS, GROSVENOR, ANNA LANE, BRUTUS, CHAREL UYS, REYGERSDAL, MEERMIN, PALMER AVENUE, GROSVENOR INTO GARDENIA, KERRIA, CHAREL UYS, DASSENBERG DRIVE, WESTCOAST ROAD, BLAAUWBERG (VIA TABLE VIEW SHOPPING CENTRE), KOEBERG ROAD, (VIA KILLARNEY TERMINUS), MONTAGUE DRIVE, BOSMANDAM ROAD, N7, VANGUARD DRIVE, KLIPFONTEIN ROAD, HEINS ROAD, LANSDOWNE ROAD, OTTERY ROAD, LONEDOWN ROAD, STONELANDS ROADS, SURREN ROAD, HANOVER PARK TERMINUS AND RETURN. C) ATLANTIS (WESFLEUR) - MAMRE AND RETURN FROM A.D.E. VIA WILLIAM GOURLAY, CHARLES PIERS, NIEL HARE ROAD, JOHN VAN NIEKERK STREET, CHAREL UYS DRIVE, CHRISTOPHER STARKE, CHAREL UYS DRIVE, OLD MAMRE/DARLING ROAD, MAMRE MAIN ROAD, AROUND TRAFFIC CIRCLE, ENON ROAD, PARADISE ROAD, SILVERSTREAM ROAD, TO CNR. OLD MAMRE/DARLING ROAD AND RETURN. D) ATLANTIS (WESFLEUR) - MALMESBURY AND RETURN FROM A.D.E. VIA WILLIAM GOURLAY, CHARLES PIERS, NIEL HARE ROAD, JOHN VAN NIEKERK STREET, CHAREL UYS, JOHAN VAN NIEKERK STREET, CHRISTOPHER STARKE, CHAREL UYS, MELKBOS STREET (ATLANTIS INDUSTRIA), KLEIN DASSENBERG DRIVE, Ν7 TOWARDS KALBASKRAAL ROAD, ONTO KALBASKRAAL ROAD, N7, ABBOTSDALE ROAD, DISTA STREET, ACACIA STREET, JAKARANDA STREET, ACRELAAN, FRAISIA STREET, GARDENTA STREET, HIVICUS STREET, LEEUBEKKIE STREET, HANEKOM STREET, GARDENIA STREET, IRIS STREET, JAKARANDA STREET, ZAMIA STRAAT, MALMESBURY TERMINUS AND RETURN. TO AND FROM MITCHELLS PLAIN

************************ A) MITCHELLS PLAIN - NYANGA STATION FROM THE TERMINUS IN MITCHELLS PLAIN (TOWN CENTRE), EISLEBEN ROAD OR WELTEVREDEN ROAD, LANSDOWNE ROAD, DUINEFONTEIN ROAD, NYANGA STATION AND RETURN. B) MITCHELLS PLAIN - MANNENBERG TERMINUS MITCHELLS PLAIN TERMINUS (TOWN CENTRE), EISLEBEN ROAD OR WELTEVREDEN ROAD. LANSDOWNE ROAD, VYGEKRAAL STREET, MANENBERG TERMINUS AND RETURN. C) MITCHELLS PLAIN - BLUE WATERS HOLIDAY RESORT FROM TERMINUS IN MITCHELLS PLAIN (TOWN CENTRE), VIA SWARTKLIP ROAD TO THE MUNICIPAL OFFICE IN BLUE WATERS HOLIDAY RESORT AND RETURN. D) MITCHELLS PLAIN - SWARTKLIP INDUSTRIA ***** FROM TERMINUS IN MITCHELLS PLAIN (TOWN CENTRE) VIA MORGENSTER TO THE TERMINUS AT SWARTKLIP INDUSTRIA AREA AND RETURN. E) MITCHELLS PLAIN - CROSSROADS ****************************** FROM TERMINUS IN MITCHELLS PLAIN (TOWN CENTRE) VIA EISLEBEN ROAD TO TERMINUS IN CROSSROADS AND RETURN. F) MITCHELLS PLAIN TERMINUS - MITCHELLS PLAIN RAILWAY STATION BETWEEN TERMINUS IN MITCHELLS PLAIN (TOWN CENTRE) AND THE RAILWAY STATION IN MITCHELLS PLAIN AND RETURN. G) MITCHELLS PLAIN INTERNAL ROUTE *********************************** LENTEGEUR STATION BUS TERMINUS, LAVENDER ROAD, MERRYDALE ROAD, SNAPDRAGON ROAD, EISLEBEN ROAD, EROS WAY, MITCHELL AVENUE, MORGENSTER ROAD, WESTGATE MALL, MORGENSTER ROAD, DAGBREEK STREET, PARK ROAD, THE CEDARS, WELTEVREDEN, SPINE ROAD, CARAVELLE ROAD, MERRYDALE ROAD, SPINE ROAD, KATDORING STREET 6TH AVENUE 7TH AVENUE, TOWN CENTRE TERMINUS AND RETURN. H) STRANDFONTEIN - BUCK ROAD TERMINUS FROM STRANDFONTEIN (SUBURB OF MITCHELLS PLAIN) VIA STRANDFONTEIN ROAD, FIFTH AVENUE TO BUCK ROAD TERMINUS AND RETURN. I) STRANDFONTEIN - HANOVER PARK TERMINUS FROM STRANDFONTEIN (SUBURB OF MITCHELLS PLAIN) VIA STRANDFONTEIN ROAD, WETTON CIRCLE, LANSDOWNE ROAD TO HANOVER PARK TERMINUS AND RETURN TO STRANDFONTEIN. J) STRANDFONTEIN - MUIZENBERG ************************* FROM STRANDFONTEIN (SUBURB OF MITCHELLS PLAIN) VIA BADEN POWELL DRIVE, ROYAL ROAD, BEACH ROAD TO ATLANTIC ROAD TERMINUS, MUIZENBERG AND RETURN VIA THE SAME ROUTE. K) MITCHELLS PLAIN - ATHLONE INDUSTRIA FROM MITCHELLS PLAIN (TOWN CENTRE) VIA WELTEVREDEN ROAD, LANSDOWNE ROAD, VANGUARD DRIVE, NEW TURFHALL ROAD, DAVID STREET, NOLL STREET, ANGELA STREET AND CLAUDE STREET TO ATHLONE INDUSTRIA AND RETURN VIA THE SAME ROUTE. THE FOLLOWING CONDITIONS ARE IMPOSED ON THIS OPERATING LICENCE IN RESPECT OF SCHEDULED BUS SERVICES.

THE OPERATING LICENCE IS ISSUED FOR A PERIOD OF FIVE YEARS OR UNTIL THE CURRENT INTERIM CONTRACT IS REPLACED BY A NEGOTIATED CONTRACT (ENTERED INTO BETWEEN THE CITY OF CAPE TOWN AND THE GOLDEN ARROW BUS SERVICES) AS CONTEMPLATED IN SECTION 41 OF THE NATIONAL LAND TRANSPORT ACT (ACT 5 OF 2009), WHICHEVER OCCURS FIRST. WHERE THE INTERIM CONTRACT BETWEEN THE PROVINCIAL GOVERNMENT AND THE OPERATING LICENCE HOLDER (INCLUDING ALL ADDENDUMS TO THIS CONTRACT) IS TERMINATED, THE OPERATING LICENCE WILL BE CANCELLED SUMMARILY. WHERE THE INTERIM CONTRACT IS AMENDED SO AS TO CHANGE THE AUTHORITY CONVEYED BY THE OPERATING LICENCE, OR TO EXTEND THE DURATION OF THE CONTRACT, THE PROVINCIAL REGULATORY ENTITY MUST AMEND THE OPERATING LICENCE ACCORDINGLY. THE SERVICE TO WHICH THE OPERATING LICENCE RELATES MUST BE PROVIDED IN ACCORDANCE WITH THE VEHICLE OPERATOR AGREEMENT ENTERED INTO BETWEEN THE PROVINCIAL GOVERNMENT AND THE OPERATING LICENCE HOLDER. CHARTER SERVICE * * * * * * * * * * * * 1.FROM POINTS WITHIN A RADIUS OF 20 KM FROM THE OPERATOR'S PLACE OF BUSINESS AT CHRISTOPHER STARK ROAD, ATLANTIS TO PLACES SITUATED WITHIN AN AREA WITH A RADIUS OF 240 KILOMETRES AND RETURN. 2.FROM POINTS WITHIN A RADIUS OF 67 KM FROM THE OPERATOR'S PLACE OF BUSINESS AT 103 BOFORS CIRCLE, EPPING INDUSTRIA TO PLACES SITUATED WITHIN AN AREA WITH A RADIUS OF 240 KILOMETRES AND RETURN. 3. FROM POINTS WITHIN THE MAGISTERIAL DISTRICTS OF BELLVILLE, CAPE TOWN, SIMONSTOWN, WYNBERG, GOODWOOD, KUILS RIVER AND BRACKENFELL TO PLACES SITUATED WITHIN AN AREA WITH A RADIUS OF 240 KILOMETRES AND RETURN 4.FROM POINTS WITHIN A RADIUS OF 20KM FROM MAMRE TO PLACES SITUATED WITHIN AN AREA WITH A RADIUS OF 240 KILOMETRES AND RETURN. CONVEYANCE BY TENDER OR CONTRACT: CONVEYANCE UNDERTAKEN AS AND WHEN REQUIRED - THE CONVEYANCE BY CONTRACT OR AGREEMENT WITH ANY INDUSTRIAL OR COMMERCIAL CONCERN ON THE FOLLOWING ROUTES: (A) WITHIN THE MAGISTERIAL DISTRICT OF THE CAPE, BELLVILLE, WYNBERG, GOODWOOD, KUILS RIVER AND SIMONSTOWN OF THE EMPLOYEES IN THE EMPLOY OF SUCH CONCERN BETWEEN RESIDENTIAL AREA AND PLACE OF EMPLOYMENT WITHIN THE MAGISTERIAL DISTRICTS OF THE CAPE, BELLVILLE, WYNBERG, GOODWOOD, KUILS RIVER AND SIMONSTOWN ALONG ANY EXISTING BUS ROUTE OPERATED BY THE HOLDER OR ALONG ANY COMBINATION OF SUCH ROUTES WITH A DEVIATION FROM OR TO POINTS SITUATED ON EXISTING BUS ROUTES TO OR FROM POINTS SITUATED WITHIN A RADIUS OF 3 KM FROM SUCH ROUTES AND RETURN. TIMETABLE: AS AND WHEN REQUIRED. SCALE OF CHARGES: AS CONTRACTED (B) PERSONS ATTENDING SOCIAL FUNCTIONS OR OTHER PLACES OF AMUSEMENT OR SIGHTSEEING TOURS TO PLACES OF INTEREST OR ATTENDING PICNICS AND SPORTS. FROM ANY PLACE SITUATED NOT MORE THAN 2KM FROM ANY OTHER PLACE SITUATED NOT MORE THAN 2 KM FROM AN EXISTING AUTHORISED ROUTE OF THE HOLDER. (C) PERSONS ATTENDING HOSPITALS OR CLINICS FOR THE PURPOSE OF RECEIVING MEDICAL TREATMENT OR UNDERGOING MEDICAL EXAMINATIONS FROM ANY PLACE SITUATED NOT MORE THAN 2 KM FROM ANY EXISTING AUTHORISED ROUTE OR THE

HOLDER TO HOSPITALS OR CLINICS SITUATED NOT MORE THAN 2KM FROM AN EXISTING AUTHORISED ROUTE OF THE HOLDER AND RETURN. GENERIC CONDITIONS IMPOSED ON THIS OPERATING LICENCE IN TERMS OF SECTION 57(5) OF THE NLTA 5/2009: A).THAT THE SERVICE AUTHORIZED BY THE OPERATING LICENCE IS PROVIDED WITH Α VEHICLE THAT IS AT ALL TIMES COMPLIANT WITH THE CONDITIONS OF THE NATTONAL. ROAD TRAFFIC ACT (93 OF 1996) AND THE NATIONAL LAND TRANSPORT ACT (ACT 5 OF 2009). B).THAT THE SERVICE AUTHORIZED BY THE OPERATING LICENCES IS AT ALL TIMES PROVIDED IN A MANNER THAT IS SAFE FOR PASSENGERS AND THAT PASSENGERS ARE ΑТ ALL TIMES TREATED WITH RESPECT AND DIGNITY. C).THAT THE OPERATING LICENCE ONLY BE USED IN RESPECT OF THE VEHICLE SPECIFIED THEREIN. D).THE OPERATOR MUST ENSURE THAT THE DRIVER OF THE VEHICLE SPECIFIED IN THE OPERATING LICENCE IS PROPERLY LICENCED AND HOLD THE REQUIRED PROFESSIONAL DRIVING PERMIT (PRDP). E). THAT THE OPERATOR AND HIS OR HER AUTHORISED EMPLOYEES ALWAYS MAINTAIN GOOD RELATIONS WITH THE GOVERNMENT DEPARTMENTS. F). THE OPERATOR OR HIS OR HER AUTHORISED EMPLOYEES MAY NOT THREATEN OR INTIMIDATE ANY PERSON OR FELLOW OPERATORS. G).WHERE THE OPERATOR OR HIS OR HER AUTHORISED EMPLOYEES IS INVOLVED IN VIOLENT CONFRONTATIONS, THE OPERATING LICENCE WILL BE SUMMARILY CANCELLED USING THE PROVISIONS OF SECTION 79 OF THE NLTA. H). THE OPERATOR AND HIS OR HER AUTHORISED EMPLOYEES MAY NOT DISRUPT ANY GOVERNMENT MEETINGS. I). THE VEHICLE SPECIFIED IN THIS OPERATING LICENCE IS REGISTERED IN THE NAME OF THE OPERATING LICENCE HOLDER J).A DUPLICATE ORIGINAL OPERATING LICENCE MARKED "FOR THE FILE" HAS BEEN ISSUED FOR THE SAME VEHICLE. THE SERIAL NUMBER OF THIS FACE VALUE DOCUMENT IS 3440602. THIS DUPLICATE DOCUMENT MUST BE KEPT IN A SAFE PLACE BY THE OPERATOR (NOT IN THE VEHICLE) AND CANNOT BE USED TO PROVIDE ANY FORM OF PUBLIC TRANSPORT SERVICE. K.WHERE THE ORIGINAL OPERATING LICENCE "MARKED FOR THE VEHICLE" IS LOST OR DAMAGED, THE HOLDER MUST IMMEDIATELY APPLY FOR A DUPLICATE OPERATING LICENCE. THE DUPLICATE ORIGINAL OPERATING LICENCE MARKED "FOR THE FILE" MAY HOWEVER BE USED BY THE OPERATOR DURING COURT CASES TO SHOW THAT THE VEHICLE IS LINKED TO A VALID OPERATING LICENCE. L).WHERE THE DUPLICATE ORIGINAL OPERATING LICENCE MARKED "FOR THE FILE" TS USED TO PROVIDE A PUBLIC TRANSPORT SERVICE WITH A VEHICLE NOT SPECIFIED THEREIN (DIFFERENT REGISTRATION, CHASSIS OR ENGINE NUMBER), THE OPERATING LICENCE WILL BE SUMMARILY WITHDRAWN USING THE PROVISIONS OF SECTION 79 OF THE NATIONAL LAND TRANSPORT ACT (ACT NO.5 OF 2009). IN SUCH CASES, THE OPERATOR WILL HAVE TO SURRENDER BOTH ORIGINAL OPERATING LICENCES AS WELL AS DISTINGUISHING MARKS RELATING TO THE SERVICE.

OP.8246957. (2) BHOKWENI NZUZO ALFRED NA ID NO 7803065832081. (3) DISTRICT: VREDENBURG. POSTAL ADDRESS: 57 FRANSMAN STREET, LAINGVILLE,

7390. (4) ADDITIONAL AUTHORITY, PERMIT NO. 1803981/1 FROM BHOKWENI NZUZO ALFRED NA (15 X PASSENGERS, DISTRICT: VREDENBURG). (5) 1 X 15 PASSENGERS. (6) THE CONVEYANCE OF TAXI PASSENGERS. (7) AUTHORITY: Permit No. 1803981/1 792.LAINGVILLE - STOMPNEUSBAAI _____ VANAF HOOFSTRAAT LAINGVILLE, REGS IN ST HELENAWEG OOR WEST POINT, OOR STEENBERG'S COVE, NA SANDY POINT, MID WEST, VERBY COLUMBINE NA STOMPNEUSBAAI EN TERUG OOR DIESELFDE ROETE. 791.LAINGVILLE - VREDENBURG _____ VANAF HOOFSTRAAT LAINGVILLE, LINKS IN ST HELENAWEG, REGS BY VELDDRIF KRUISING, OP VELDDRIFWEG OP PAD NA VREDENBURG, REGS IN HILLSTRAAT, LINKS ΙN MARKSTRAAT NA TAXI STAANPLEK IN MARKSTRAAT VREDENBURG EN TERUG OOR DIESELFDE ROETE. THE FOLLOWING CONDITIONS WILL BE IMPOSED ON THIS MINIBUS-TAXI OPERATING LICENCES IN TERMS OF SECTION 57(5) OF THE NLTA: A) THAT THE VEHICLE LINKED TO THE OPERATING LICENCE, WHILST IN A PUBLIC TRANSPORT FACILITY IS OPERATED IN ACCORDANCE WITH THE MANAGEMENT PRACTICES AND OR REGULATIONS THAT THE MUNICIPALITY HAS PUT IN PLACE AT THE FACILITY. B) THAT THE OPERATOR AT ALL TIMES ADHERES TO THE CODE OF CONDUCT AND MINIMUM STANDARD CONSTITUTION AS SPECIFIED BY THE OFFICE OF THE PROVINCIAL TRANSPORT REGISTRAR. C) THAT THE SERVICE AUTHORIZED BY THE OPERATING LICENCE IS PROVIDED ON A DAILY BASIS. WHERE THE VEHICLE IS INOPERATIVE FOR A PERIOD OF MORE THAN A WEEK, THE ONUS IS ON THE OPERATOR TO INFORM THE REGULATORY ENTITY AND THE OFFICE OF THE PROVINCIAL TRANSPORT REGISTRAR OF SUCH INACTIVITY. D) THAT THE SERVICE AUTHORIZED BY THE OPERATING LICENCE IS PROVIDED WITH А VEHICLE THAT IS AT ALL TIMES COMPLIANT WITH THE CONDITIONS OF THE NATIONAL ROAD TRAFFIC ACT (93 OF 1996) AND THE NATIONAL LAND TRANSPORT ACT (ACT 5 OF 2009). E) THAT THE SERVICE AUTHORIZED BY THE OPERATING LICENCES IS AT ALL TIMES PROVIDED IN A MANNER THAT IS SAFE FOR PASSENGERS AND THAT PASSENGERS ARE AT ALL TIMES TREATED WITH RESPECT AND DIGNITY. F) THAT PASSENGERS ARE NOT PICKED UP AT ANY OTHER MINIBUS-TAXI FACILITY OTHER THAN THOSE SPECIFIED IN THE OPERATING LICENCE. G) THAT PASSENGERS ARE NOT PICKED UP AT ANY OTHER MINIBUS-TAXI FACILITY OTHER THAN THOSE SPECIFIED IN THE OPERATING LICENCE. H) THAT THE OPERATOR ONLY PROVIDES MINIBUS-TAXI TYPE SERVICES ON THE ROUTE(S) AUTHORIZED BY THE OPERATING LICENCE. I) THAT THE OPERATOR ONLY DISPLAYS THE LOGO OF THE ASSOCIATION HE OR SHE TS REGISTERED WITH. J) THE OPERATING LICENCE WILL BE SUMMARILY CANCELLED IN THE EVENT OF THE OPERATOR RESIGNING FROM THE ASSOCIATION WHO PROVIDED THE SUPPORT LETTER FOR THE GRANTING OF THE APPLICATION. K) IN THE EVENT OF THE OPERATOR BEING DEREGISTERED BY THE OFFICE OF THE PROVINCIAL TRANSPORT REGISTRAR, THE OPERATING LICENCE WILL BE

CANCELLED

IMMEDIATELY.

L) THE OPERATOR MUST ENSURE THAT THE DRIVER OF THE VEHICLE SPECIFIED IN THE OPERATING LICENCE IS PROPERLY LICENCED AND HOLD THE REQUIRED PROFESSIDRIVING PERMIT (PRDP). GENERIC CONDITIONS A) A DUPLICATE ORIGINAL OPERATING LICENCE MARKED "FOR THE FILE" HAS BEEN ISSUED FOR THE SAME VEHICLE. THE SERIAL NUMBER OF THIS FACE VALUE DOCUMENT IS 3441122 THIS DUPLICATE DOCUMENT MUST BE KEPT IN A SAFE PLACE BY THE OPERATOR (NOT IN THE VEHICLE) AND CANNOT BE USED TO PROVIDE ANY FORM OF PUBLIC TRANSPORT SERVICE. B) WHERE THE ORIGINAL OPERATING LICENCE "MARKED FOR THE VEHICLE" IS LOST OR DAMAGED, THE HOLDER MUST IMMEDIATELY APPLY FOR A DUPLICATE OPERATING LICENCE. THE DUPLICATE ORIGINAL OPERATING LICENCE MARKED "FOR THE FILE" MAY HOWEVER BE USED BY THE OPERATOR DURING COURT CASES TO SHOW THAT THE VEHICLE IS LINKED TO A VALID OPERATING LICENCE. C) WHERE THE DUPLICATE ORIGINAL OPERATING LICENCE MARKED "FOR THE FILE" TS USED TO PROVIDE A PUBLIC TRANSPORT SERVICE WITH A VEHICLE NOT SPECIFIED THEREIN (DIFFERENT REGISTRATION, CHASSIS OR ENGINE NUMBER), THE OPERATING LICENCE WILL BE SUMMARILY WITHDRAWN USING THE PROVISIONS OF SECTION 79 OF THE NATIONAL LAND TRANSPORT ACT (ACT NO.5 OF 2009). IN SUCH CASES, THE OPERATOR WILL HAVE TO SURRENDER BOTH ORIGINAL OPERATING LICENCES AS WELL AS DISTINGUISHING MARKS RELATING TO THE SERVICE. D) THE VEHICLE IDENTIFIED IN THIS OPERATING LICENCE IS REGISTERED IN THE NAME OF THE OPERATING LICENCE HOLDER. E) THE VEHICLE SPECIFIED IN THIS OPERATING LICENCE MUST EITHER BE REGISTERED IN THE NAME OF THE OPERATING LICENCE HOLDER OR THE HOLDER MUST BE REGISTERED AS THE OPERATOR OF THAT VEHICLE IN TERMS OF A VEHICLE LEASE AGREEMENT. WHERE SUCH A LEASE AGREEMENT IS TERMINATED PREMATURELY THE OPERATING LICENCE WILL BE SUSPENDED UNTIL A NEW VEHICLE IS PROCURED OR UNTIL A NEW LEASE AGREEMENT IS ENTERED INTO. THIS OPERATING LICENCE HAS BEEN USED PREVIOUSLY FOR SCRAPPING PURPOSES ADDITIONAL AUTHORITY _____ VREDENBURG TO CAPE TOWN _____ FROM VREDENBURG, RIGHT INTO JACOB SADIE STREET, LEFT INTO MARKET STREET, RIGHT INTO MAIN ROAD, VREDENBURG ALONG THE MAIN ROAD TO THE R27 ALONG THE R27 (WEST COAST ROAD) WHICH BECOMES THE OTTO DU PLESIS DRIVE, WHICH BECOMES THE MARINE DRIVE, LEFT INTO TABLE BAY BOULEVARD, LEFT INTO OSWALD PIROW ROAD, RIGHT INTO GOODHOPE CONCOURSE AND RETURN. OP.8246958. (2) G.A.B.S. (PTY) LTD ID NO 920123407. (3) DISTRICT: GANYESA. POSTAL ADDRESS: P.O. BOX 1795, CAPE TOWN, 8000. (4) NEW APPLICATION. (5) 1 X 91 PASSENGERS. (6) THE CONVEYANCE OF PERSONS ON A PARTICULAR BUS ROUTE. (7) AUTHORITY: BUS ROUTES: * * * * * * * * * * * PASSENGERS AND THEIR PERSONAL EFFECTS, LUGGAGE AND PARCELS WITHIN THE MAGISTERIAL DISTRICTS OF THE CAPE, WYNBERG, BELLVILLE, SIMONSTOWN, GOODWOOD AND KUILSRIVER AND PASSENGERS AND THEIR PERSONAL EFFECTS, LUGGAGE AND PARCELS OVER THE FOLLOWING ROUTES CITY - BLOUBERG - MELKBOSSTRAND - FROM RIEBEECK STREET, ADDERLEY STREET,

HEERENGRACHT, HERTZOG BOULEVARD, PIROW STREET, NATIONAL ROAD, MARINE DRIVE, PAARDEN ISLAND ROAD, CARLISLE STREET, NEPTUNE STREET, SERVICE ROAD, SECTION STREET, KOEBERG ROAD TO KILLARNEY, THEN BLOUBERG MAIN ROAD, OTTO DU PLESSIS DRIVE, SIR DAVID BAIRD DRIVE, BLOUBERG, THEN ALONG SIR BAIRD DRIVE, OTTO DU PLESSIS DRIVE, 11TH AVENUE (MELKBOSSTRAND), MOSTERT STREET, TO TERMINUS ΤN 6TH AVENUE: RETURNING VIA 6TH AVENUE, OTTO DU PLESSIS DRIVE, THEN SAME ROUTE AS FAR AS HEERENGRACHT, HANS STRIJDOM AVENUE, LONG STREET TO RIEBEECK STREET. SCOTTSDENE (KRAAIFONTEIN) - HOCROFT FARM - DURBANVILLE FROM SCOTTSDENE (KRAAIFONTEIN) ALONG THE OLD PAARL ROAD LEFT INTO AND ALONG. THE FISANTEKRAAL - AGTER PAARL ROAD THEN LEFT INTO AND ALONG THE MALMESBURY - DURBANVILLE ROAD TO A TERMINAL POINT IN DURBANVILLE. RETURN VIA THE SAME ROUTE. BELLVILLE STATION - KRAAIFONTEIN - SCOTTSDENE AND DE NOVO FROM BLANCKENBERG STREET AND/OR CHARL MALAN STREET ALONG RAILWAY STREET, WILSHAMER STREET, CHARL MALAN STREET, DURBAN STREET, VOORTREKKER ROAD, OLD PAARL ROAD, AS FAR AS DE NOVO - RETURNING VIA OLD PAARL ROAD, VOORTREKKER ROAD, DURBAN STREET, RAILWAY STREET, BLANCKENBERG STREET AND WILSHAMMER STREET TO CHARL MALAN STREET. BELLVILLE STATION - BLACKHEATH - LAYMORE FARM FROM BELLVILLE STATION, VIA SOUTH STREET, BLANCKENBERG STREET, WILSHAMMER STREET, CHARL MALAN STREET, VOORTREKKER ROAD, STRAND ROAD, STATION ROAD TO KUILS RIVER STATION, RETURNING TO STRAND ROAD AND CONTINUING AS FAR AS: A. JUNCTION OF WIMBLEDON ROAD, THEN ALONG WIMBLEDON ROAD TO B.M.C. MOTOR COMPANY WORKS, RETURNING VIA SAME ROUTE TO BELLVILLE STATION. B. LAYMORE FARM, RETURNING VIA SAME ROUTE TO BELLVILLE STATION. EERSTE RIVER - KLEINVLEI ******************** FROM EERSTE RIVER STATION VIA THE STRAND ROAD THEN ALONG KLEINVLEI STREET AND KEEROM STREET TO A POINT AT THE END OF THE EXISTING KEEROM STREET NEAR ITS INTERSECTION WITH PROTEA AVENUE. RETURN VIA THE SAME ROUTE TO EERSTE RIVER STATION. MOWBRAY - CALTEX REFINERY - POTSDAM ***** FROM MOWBRAY VIA DURBAN ROAD, KLIPFONTEIN ROAD, ATHLONE, KLIPFONTEIN ROAD, VANGUARD DRIVE, GUNNERS CIRCLE, VANGUARD DRIVE AND BOUNDARY ROAD AND MALMESBURY NATIONAL ROAD (N7), TO CALTEX (AFRICA) LIMITED REFINERY AND POTSDAM. KILLARNEY - NUCLEAR POWER STATION AT DUINEFONTEIN

FROM THE CAMBRIDGE HOTEL, MILNERTON VIA KOEBERG ROAD TO KILLARNEY THEN VIA BLOUBERG MAIN ROAD, OTTO DU PLESSIS DRIVE, SIR DAVID BAIRD DRIVE, BLOUBERG THEN ALONG SIR DAVID BAIRD DRIVE, OTTO DU PLESSIS DRIVE, 11TH AVENUE (MELKBOSSTRAND) MOSTERT STREET AS FAR AS MELKBOSSTRAND TERMINUS IN 6TH AVENUE THEN ALONG THE DUINEFONTEIN ROAD AS FAR AS THE NUCLEAR POWER STATION AT DUINEFONTEIN. RETURN VIA THE SAME ROUTE. HANOVER PARK - FIRGROVE (DIRECT) ***** FROM FIRGROVE STATION ROAD, INTO VOORTREKKER ROAD PASS FAURE STATION, LEFT INTO THE STELLENBOSCH NATIONAL ROAD, RIGHT INTO OLD STRAND ROAD, LEFT INTO THE KUILS RIVER NATIONAL ROAD, RIGHT INTO THE SWARTKLIP ROAD, OVER THE RAILWAY CROSSING TO CROSSROADS AT PHILIPPI. ALONG LANSDOWNE ROAD INTO HANOVER PARK AVENUE, SURRAN ROAD, STONELANDS ROAD, LONSTON ROAD, TO A TERMINAL POINT IN LANSPORT ROAD, HANOVER PARK TERMINUS. RETURN VIA THE SAME ROUTE. FIRGROVE - HANOVER PARK (VIA COAST ROAD) FROM FIRGROVE STATION VIA OLD STRAND ROAD LEFT INTO AND ALONG STELLENBOSCH ROAD OVER NATIONAL ROAD (N2) BRIDGE INTO THE COASTAL ROAD (BADEN POWELL DRIVE) RIGHT INTO AND ALONG SWARTKLIP ROAD LEFT INTO LANSDOWNE ROAD RIGHT INTO HEIN ROAD LEFT INTO LANSDOWNE ROAD AS FAR AS HANOVER PARK TERMINUS. RETURN VIA THE SAME ROUTE. DASSENBERG - KILLARNEY ***** FROM DASSENBERG - SIDING AND CHATSWORTH ALONG THE LOCAL ROAD TO ITS INTERSECTION WITH CAPE TOWN/MALMESBURY NATIONAL ROAD (N7) ALONG THE NATIONAL ROAD TO ITS INTERSECTION WITHIN THE ROAD LEADING TO POTSDAM. THROUGH POTSDAM TO AN INTERCHANGE POINT AT KILLARNEY. RETURN VIA SAME ROUTE. KILLARNEY - HANOVER PARK ****************** FROM KILLARNEY VIA KOEBERG ROAD, PLATTERKLOOF ROAD, MALMESBURY NATIONAL ROAD (N7), VANGUARD DRIVE, HEIN ROAD AND LANSDOWNE ROAD TO HANOVER PARK TERMINUS. RETURN VIA SAME ROUTE. DASSENBERG SIDING - CAPE TOWN VIA NATIONAL ROAD FROM DASSENBERG SIDING VIA CHATSWORTH AND GROENRIVIER ONTO AND ALONG THE NATIONAL ROAD (N7), KOEBERG ROAD, VOORTREKKER ROAD, ALBERT ROAD, RUSSEL STREET, SIR LOWRY ROAD, PIROW STREET OVER PIROW BRIDGE TO TERMINAL POINT ON THE CAPE TOWN GOLDEN ACRE. RETURN VIA THE SAME ROUTE, SUBJECT TO THE CONDITION THAT ON THE FORWARD JOURNEY TO CAPE TOWN NO PASSENGERS BE PICKED UP ALONG THE NATIONAL ROAD (N7) AND ON THE RETURN JOURNEY FROM CAPE TOWN NO PASSENGERS BE SET DOWN ALONG THE NATIONAL ROAD (N7). MALMESBURY ROUTE DESCRIPTION: ***** A) MALMESBURY VIA ABBOTSDALE/KILLARNEY - CAPE TOWN DEPART MALMESBURY TERMINUS IN ZAMIA STREET, LEFT JAKARANDA, LEFT UNKNOWN STREET, LEFT IRIS, RIGHT GARDENIA, RIGHT HANEKOM, LEFT LEEUBEKKIE, LEFT

HIVICUS, RIGHT GARDENIA, LEFT FRAISIA, LEFT ACRELAAN, RIGHT JAKARANDA, RIGHT ACACIA, LEFT DISIA, RIGHT ABBOTSDALE ROAD, LEFT N7, RIGHT POTSDAM, KOEBERG ROAD, (VIA KILLARNEY) KOEBERG ROAD, RIGHT VOORTREKKER ROAD, RIGHT AROUND SALT RIVER TRAFFIC CIRCLE INTO ALBERT ROAD, NEWMARKET ROAD, STRAND STREET EXT., LEFT BUITEKANT STREET TO CAPE TOWN, GOLDEN ACRE. B) CAPE TOWN - MALOMESBURY VIA KILLARNEY/ABBOTSDALE DEPART FROM CAPE GOLDEN ACRE, TO BUITEKANT STREET RIGHT STRAND STREET EXT, NEWMARKET ROAD, ALBERT ROAD, INTO SALT RIVER TRAFFIC CIRCLE ARUND LEFT VOORTREKKER ROAD, LEFT KOEBERG ROAD (VIA KILLARNEY) KOEBERG ROAD, POTSDAM, LEFT N7 RIGHT ABBOTDALE ROAD, LEFT DISIA, RIGHT ACACIA, LEFT JAKARANDA, LEFT ACRELAAN RIGHT FRAISIA RIGHT GARDENIA LEFT HIVICUS, RIGHT LEEUBEKKIE RIGHT HANEKOM LEFT GARDENIA, LEFT IRIS, RIGHT UNKNOWN STREET, RIGHT JAKARANDA, RIGHT ZAMIA STREET, TO MALMESBURY TERM. C) CAPE TOWN - WESBANK (MALMESBURY) VIA KILLARNEY/ABBOTSDALE DEPART FROM CAPE TOWN TO BUITEKANT STREET RIGHT, RIGHT STRAND STREET EXT., NEWMARKET ROAD, ALBERT ROAD, INTO SALT RIVER TRAFFIC CIRCLE AROUND LEFT VOORTREKKER ROAD, LEFT KOEBERG (VIA KILLARNEY) KOEBERG ROAD, POTSDAM, LEFT N7 RIGHT ABBOTSDALE ROAD, LEFT DISIA, RIGHT ACACIA, LEFT JAKARANDA, LEFT ACRELAAN, RIGHT FRAISIA, RIGHT GARDENIA, LEFT HIVICUS, RIGHT LEEUBEKKIE, RIGHT HANEKOM, LEFT GARDENIA, LEFT IRIS, RIGHT UNKNOWN STREET, RIGHT JAKARANDA, RIGHT ZAMIA STREET, IN VIA MALMESBURY TERM VIA IRIS ROAD, ALPHA, RIGHT MYRTLE ROAD, RIGHT THEN WESTBANK PARKING AREA. D) WESBANK (MALMESBURY) - CAPE TOWN VIA ABBOTSDALE/KILLARNEY DEPART FROM WESBANK PARKING AREA, THEN LEFT MYRTLE ROAD, RIGHT ALPHA, IRIS ROAD VIA MALMESBURY TERMINUS IN ZAMIA STREET, LEFT JAKARANDA, LEFT UNKNOWN STREET, LEFT IRIS, RIGHT GARDENIA, RIGHT HANEKOM, LEFT LEEUBEKKIE, LEFT HIVICUS, RIGHT GARDENIA, LEFT FRAISIA, LEFT ACRELAAN, RIGHT JAKARANDA, RIGHT ACACIA, LEFT DISIA, RIGHT ABBOTSDALE ROAD, LEFT N7, RIGHT POTSDAM, KOEBERG ROAD, (VIA KILLLARNEY) KOEBERG ROAD, RIGHT VOORTREKKER ROAD, RIGHT AROUND SALT RIVER TRAFFIC CIRCLE INTO ALBERT ROAD, NEWMARKET ROAD, STRAND STREET EXT., LEFT BUITEKANT STREET TO CAPE TOWN GOLDEN ACRE. E) MALMESBURY - A.D.E. VIA ABBOTSDALE/KALBASKRAAL/ATLANTIS IND DEPART MALMESBURY TERMINUS IN ZAMIA STREET, LEFT JAKARANDA, LEFT UNKNOWN STREET, LEFT IRIS, RIGHT GARDENIA, RIGHT HANEKOM, LEFT LEEUBEKKIE, LEFT HIVICUS, RIGHT GARDENIA, LEFT FRAISIA, LEFT ACRELAAN, RIGHT JAKARANDA, RIGHT ACACIA, LEFT DISIA, RIGHT ABBOTSDALE ROAD, LEFT N7, LEFT INTO KALBASKRAAL ROAD, THEN RETURN VIA KALBASKRAAL ROAD TOWARDS N7, THEN TURN LEFT ONTO N7, RIGHT KLEIN DASSENBERG DRIVE, RIGHT MELKBOS (ATLANTIS IND), LEFT CHRISTOPHER STARKE, THEN ACROSS CHAREL UYS INTO CHRISTOPHER STARKE, LEFT JOHN VAN NIEKERK, THEN OVER CHAREL UYS INTO JOHAN VAN NIEKERK, THEN RIGHT NEIL HARE, RIGHT CHARLES PIERS, RIGHT VIA WILLIAM GOURLAY TO A.D.E. F) A.D.E. MALMESBURY VIA ATLANTIS IND/KALBASKRAAL/ABBOTSDALE DEPART FROM A.D.E. TO GOURLAY WILLIAM VIA LEFT CHARLES PIERS, LEFT NEIL HARE, THEN LEFT JOHN VAN NIEKERK, INTO CHAREL UYS, THEN OVER JOHAN VAN NIEKERK, CHRISTOPHER STARKE, INTO CHAREL UYS, THEN CHRISTOPHER STARKE,

No. 35418 361

RIGHT (ATLANTIS IND) MELKBOS LEFT KLEIN DASSENBERG DRIVE, LEFT N7 ONTO TURN RIGHT N7 RIGHT TOWARDS KALBASKRAAL ROAD, VIA THEN RETURN RIGHT ABBOTSDALE ROAD, LEFT DISIA, RIGHT ACACIA, LEFT JAKARANDA, LEFT ACRELAAN, RIGHT FRAISIA, RIGHT GARDENIA, LEFT HIVICUS, RIGHT LEEUBEKKIE RIGHT HANEKOM, LEFT GARDENIA, LEFT IRIS, RIGHT UNKNOWN STREET, JAKARANDA, RIGHT ZAMIA STREET, TO MALMESBURY TERM. G) MALMESBURY VIA ABBOTSDALE/KALBASKRAAL/KILLARNEY - CAPE TOWN DEPART MALMESBURY TERMINUS IN ZAMIA STREET, LEFT JAKARANDA, LEFT UNKNOWN STREET, LEFT IRIS, RIGHT GARDENIA, RIGHT HANEKOM, GARDENIA, RIGHT HANEKOM, LEFT LEEUBEKKIE, LEFT HIVICUS, RIGHT GARDENIA, LEFT FRAISIA, LEFT ACRELAAN, RIGHT JAKARANDA, RIGHT ACACIA, LEFT DISIA, RIGHT ABBOTSDALE ROAD, LEFT Ν7. RIGHT POTSDAM, KOEBERG ROAD, (VIA KILLARNEY) KOEBERG ROAD, RIGHT VOORTREKKER ROAD, RIGHT AROUND SALT RIVER TRAFFIC CIRCLE INTO ALBERT ROAD. NEWMARKET ROAD, STRAND STREET EXT., LEFT BUITEKANT STREET TO CAPE TOWN GOLDEN ACRE. H) CAPE TOWN - MALMESBURY VIA KILLARNEY / KALBASKRAAL / ABBOTSDALE DEPART FROM CAPE TOWN GOLDEN ACRE TO BUITEKANT STREET, RIGHT STRAND STREET, EXT NEWMARKET ROAD, ALBERT ROAD, INTO SALT RIVER TRAFFIC CIRCLE AROUND LEFT VOORTREKKER ROAD, LEFT KOEBERG ROAD, (VIA KILLARNEY) KOEBERG ROAD, POTSDAM LEFT N7 RIGHT ABBOTSDALE ROAD, LEFT DISIA LEFT JARKANDA, RIGHT ACRELAAN, RIGHT FRAISIA, RIGHT GARDENIA LEFT HIVICUS, RIGHT LEEUBEKKIE, RIGHT HANEKOM, LEFT GARDENIA, LEFT IRIS RIGHT UNKNOWN STREET, RIGHT JAKARANDA, RIGHT ZAMIA STREET, TO MALMESBURY TERM. I) MALMESBURY - PHILIDELHIA ****** DEPART MALMESBURY TERMINUS VIA MALMESBURY MAIN ROAD, LEFT OLD MAMRE/DARLING ROAD, LEFT PHILAPDELPHIA ROAD TO PHILADELPHIA TERMINUS. J) PHILADELPHIA - MALMESBURY DEPART FROM RIGHT PHILAPDELPHIA ROAD TO PHILADELPHIA TERMINUS, RIGHT OLD MAMRE/DARLING ROAD, MALMESBURY TERMINUS VIA MALMESBURY MAIN ROAD. K) MALMESBURY - DASSENBERG VIA ABBOTSDALE/KALBASKRAAL DEPART MALMESBURY TERMINUS IN ZAMIA STREET, LEFT JAKARANDA, LEFT UNKNOWN STREET, LEFT IRIS, RIGHT GARDENIA, RIGHT HANEKOM, LEFT LEEUBEKKIE, LEFT HIVICUS, RIGHT GARDENIA, LEFT FRAISIA, LEFT ACRELAAN, RIGHT JAKARANDA, RIGHT ACACIA, LEFT DISIA, RIGHT ABBOTSDALE ROAD, RIGHT N7 LEFT DASSENBERG MAIN ROAD TO DASSENBERG TERMINUS L) DASSENBERG - MALMESBURY ***** DEPART FROM DASSENBERG TERM TO DASSEBERG MAIN ROAD, RIGHT DARLING ROAD/OLD MAMRE INTO MALMESBURY ROAD, VIA MALMESBURY. M) MALMESBURY - DASSENBERG

DEPART MALMESBURY TERMINUS VIA MALMESBURY ROAD LEFT INTO OLD MAMRE/DARLING ROAD, LEFT DASSENBERG MAIN ROAD TO DASSENBERG TERMINUS. N) CHATSWORTH VIA DASSENBERG - MALMESBURY DEPART CHATSWORTH TERMINUS IN QUEENS ROAD, LEFT HUDSONSEN ROAD, RIGHT 1ST AVENUE, LEFT MALMESBURY ROAD, RIGHT LINKS, RIGHT MOUNTVIEW ROAD, RIGHT 2ND AVENUE, LEFT ABBOT STREET, RIGHT 5TH AVENUE INTO CHATSWORTH MAIN ROAD, LEFT DASSENBERG MAIN ROAD, LEFT N7, VIA MALMESBURY ROAD TO MALMESBURY TERMINUS. O) MALMESBURY - CHATSWORTH VIA DASSENBERG ***** DEPART FROM MALMESBURY TERMINUS TO MALMESBURY ROAD VIA N7 RIGHT DASSENBERG MAIN ROAD, RIGHT CHARTWORTH MAIN ROAD, INTO 5TH AVENUE, LEFT ABBOT STREET. RIGHT 2ND AVENUE LEFT MOUNTVIEW ROAD LEFT LINKS, LEFT MALMESBURY ROAD, RIGHT 1ST AVENUE, LEFT HUDSONSEN ROAD, RIGHT QUEENS ROAD, IN CHATWORTH TERM. P) DARLING - MALMESBURY DEPART DARLING TERMINUS IN 17TH AVENUE, LEFT DURBAN ROAD, LEFT CALEDON, RIGHT CHURCH STREET, LEFT INTO OLD MAMRE/DARLING STREET, LEFT MALMESBURY ROAD TO TERMINUS. Q) MALMESBURY - DARLING ***** DEPART FROM TERMINUS TO MALMESBURY RIGHT DARLING/OLD MAMRE INTO RIGHT CHURCH STREET LEFT CALEDON, RIGHT DURBAN ROAD, RIGHT 17TH AVENUE DARLING TERMINUS. MALMESBURY - CAPE TOWN NOT MORE THAN 15 RESIDENTS OF MALMESBURY AND KALBASKRAAL AND RESIDENTS OF MALMESBURY, ABBOTSDALE, KALBASKRAAL AND VAN SCHOORSDRIF - EMPLOYED OR AT SCHOOL IN CAPE TOWN AND VICINITY - BETWEEN WESBANK, MALMESBURY AND THE STATION DECK, CAPE TOWN VIA - THE SAME ROUTE. ABBOTSDALE - CAPE TOWN ***** FROM MALMESBURY ALONG NATIONAL ROAD, AS FAR AS ROAD LEADING TO ABBOTSDALE, THEN THROUGH ABBOTSDALE AND KALBASKRAAL BACK INTO AND ALONG THE NATIONAL ROAD, TYGERVALLEY ROAD, KOEBERG ROAD, THROUGH MILNERTON AND BROOKLYN INTO MAITLAND THEN VIA VOORTREKKER ROAD, ALBERT ROAD, RUSSEL STREET, SIR LOWRY ROAD AND PIROW STREET, TO TERMINAL POINT ON THE CAPE TOWN STATION DECK. RETURNING VIA THE SAME ROUTE AS FAR AS THE TERMINAL POINT IN ABBOTSDALE, THEN BACK ONTO AND ALONG THE OLD CAPE TOWN/MALMESBURY ROAD INTO MALMESBURY. PHILADELPHIA - CAPE TOWN FROM MALMESBURY ALONG THE OLD MALMESBURY/CAPE TOWN ROAD AS FAR AS THE ROAD LEADING INTO ABBOTSDALE - RETURNING TO MALMESBURY VIA THE SAME ROUTE AND THEN VIA NATIONAL ROAD, THROUGH PHILADELPHIA TO VAN SCHOORSDRIFT, THEN VIA STEELWATER AND KALKFONTEIN, BACK ONTO AND ALONG THE NATIONAL ROAD AND KOEBERG ROAD, THROUGH MILNERTON INTO MAITLAND, THEN VIA VOORTREKKER ROAD, ALBERT ROAD, RUSSEL STREET, SIR LOWRY ROAD AND PIROW STREET TO TERMINAL

POINT ON THE CAPE TOWN STATION DECK. RETURNING VIA THE SAME ROUTE AS FAR AS THE TERMINAL POINT IN ABBOTSDALE THEN BACK ONTO AND ALONG THE NATIONAL ROAD INTO MALMESBURY. KALBASKRAAL - CAPE TOWN ********************* FROM MALMESBURY ALONG OLD MALMESBURY/CAPE TOWN ROAD INTO ABBOTSDALE THEN RETURNING TO AND ALONG SAME ROAD THROUGH KALBASKRAAL ONTO AND ALONG THE NATIONAL ROAD, TIGERVALLEY ROAD AND KOEBERG ROAD, THROUGH MILNERTON INTO MAITLAND THEN VIA VOORTREKKER ROAD, ALBERT ROAD, RUSSEL STREET, SIR LOWRY ROAD, PIROW STREET TO TERMINAL POINT ON THE CAPE TOWN STATION DECK. RETURNING VIA THE SAME ROUTE. MALMESBURY - CAPE TOWN (NATIONAL ROAD) FROM MALMESBURY ALONG NATIONAL ROAD AND KOEBERG ROAD, THROUGH MILNERTON INTO MAITLAND THEN VIA VOORTREKKER ROAD, ALBERT ROAD, RUSSEL STREET, SIR LOWRY ROAD, PIROW STREET TO TERMINAL POINT ON THE CAPE TOWN STATION DECK. RETURN VIA THE SAME ROUTE. MAMRE - CAPE TOWN (VIA PELLA) -********* FROM MAMRE VIA MAMRE LOCAL ROAD, DARLING ROAD AND MISSION ROAD TO PELLA, BACK ONTO AND ALONG THE DARLING ROAD AND CAPE TOWN/MALMESBURY NATIONAL ROAD, ALONG NATIONAL ROAD AND KOEBERG ROAD THROUGH POTSDAM, KILLARNEY, MILNERTON AND BROOKLYN ONTO VOORTREKKER ROAD, NEWMARKET STREET, RUSSEL STREET, SIR LOWRY ROAD, PIROW STREET, OVER PIROW BRIDGE TO TERMINAL POINT ON CAPE TOWN STATION DECK. RETURN VIA THE SAME ROUTE. MAMRE - CAPE TOWN VIA PELLA, PAARL/CAPE TOWN AND MALMESBURY/CAPE TOWN NATIONAL ROAD: ** FROM MAMRE VIA LOCAL ROAD, DARLING ROAD AND MISSION ROAD INTO PELLA, THEN VIA DARLING ROAD, MALMESBURY/CAPE TOWN NATIONAL ROAD, PAARL/CAPE TOWN NATIONAL ROAD, KOEBERG ROAD, VOORTREKKER ROAD, ALBERT ROAD, NEWMARKET STREET, RUSSEL STREET, SIR LOWRY ROAD, PIROW STREET OVER PIROW BRIDGE TO CAPE TOWN STATION DECK. RETURN VIA THE SAME ROUTE. MAMRE - CAPE TOWN (VIA MELKBOSSTRAND) ***** FROM MAMRE VIA MAMRE LOCAL ROAD AND DARLING ROAD TO ITS INTERSECTION WITH CAPE TOWN/DARLING ROAD, ALONG MELKBOSSTRAND/DARLING ROAD TO MELKBOSSTRAND, THEN ALONG THE COAST ROAD TO BLOUBERGSTRAND, THEN VIA KILLARNEY, MILNERTON AND BROOKLYN ONTO VOORTREKKER ROAD AT MAITLAND, CONTINUING ALONG VOORTREKKER ROAD, ALBERT ROAD, NEWMARKET STREET, RUSSEL STREET, SIR LOWRY ROAD, PIROW STREET OVER PIROW BRIDGE TO TERMINAL POINT ON THE CAPE TOWN STATION DECK. RETURN VIA THE SAME ROUTE. MAMRE - CAPE TOWN (VIA DASSENBERG, CHATSWORTH AND ADDERLEY ROAD) FROM MAMRE VIA SAXONWORLD, CHATSWORTH AND DASSENBERG ONTO NATIONAL ROAD, THEN VIA PHILADELPHIA, ADDERLEY ROAD, DURBANVILLE, BELLVILLE, VOORTREKKER ROAD, ALBERT ROAD, NEWMARKET STREET, RUSSEL STREET, SIR LOWRY ROAD, PIROW STREET OVER PIROW BRIDGE TO TERMINAL POINT ON THE CAPE TOWN STATION DECK. RETURN VIA THE SAME ROUTE. DARLING - MAMRE - CAPE TOWN (VIA PAARDEN EILAND) FROM TERMINAL POINT AT THE ENTRANCE TO THE TOWNSHIP AT DARLING, THROUGH MAMRE ALONG DARLING ROAD TO ITS JUNCTION WITH THE MALMESBURY/CAPE TOWN

CHAREL

NATIONAL ROAD, THEN VIA POTSDAM, KILLARNEY, MILNERTON, KOEBERG ROAD, WYATT STREET (PAARDEN EILAND) SECTION STREET, MARINE DRIVE, TABLE BAY BOULEVARD (WOODSTOCK), LOWER CHURCH STREET, NEW MARKET STREET, RUSSEL STREET, SIR LOWRY ROAD, PIROW STREET, PIROW BRIDGE TO TERMINAL POINT ON CAPE TOWN STATION DECK. RETURN VIA THE SAME ROUTE. NYANGA/GUGULETU TO CALTEX REFINERY/POTSDAM FROM NYANGA TERMINUS VIA GUGULETU AND ROADS NY6 AND NY1 TO KLIPFONTEIN ROAD THEN VIA: (A) VANGUARD DRIVE (AND LANGA) AND GUNNERS CIRCLE; AND/OR (B) NYANGA WEST ROAD, BOUNDARY ROAD, VANGUARD DRIVE, MALMESBURY NATIONAL ROAD TO CALTEX (AFRICA) LIMITED REFINERY AND POTSDAM AND RETURN VIA THE SAME ROUTE. MFULENI TO KUILS RIVER STATION VIA BLACKHEATH STATION: ROUTE A:- FROM MFULENI TOWNSHIP VIA UNNAMED ACCESS ROAD. FROM TOWNSHIP, UNNAMED ROAD, UNNAMED ROAD, UNNAMED ROAD, UNNAMED ROAD, UNNAMED ROAD, UNNAMED ROAD, MAIN ROAD, CAMPAGNE STREET, FABRIEK STREET, UNNAMED ROAD, SAMMY ROAD, STATION ROAD. RETURN VIA THE SAME ROUTE. ROUTE B - MFULENI TO KUILS RIVER STATION VIA NOOIENSFONTEIN ROAD - FROM MFULENI TOWNSHIPS VIA UNNAMED ROAD. FROM TOWNSHIPS, UNNAMED ROAD, NOOIENSFONTEIN ROAD, RAILWAY BRIDGE, DE KUILERN STREET, MURRAY STREET, UNNAMED ROAD, SAMMY ROAD, STATION ROAD. RETURN VIA THE SAME ROUTE. ROUTE C: - MFULENI - NYANGA AND GUGULETU - FROM MFULENI VIA UNNAMED ROAD, THEN ALONG OLD STRAND - CAPE TOWN ROAD TO ITS JUNCTION WITH NATIONAL ROAD N2 AT SWARTKLIP JUNCTION. THEN VIA NATIONAL ROAD N2 AS FAR AS BORCHARDS QUARRY ROAD. THEN ALONG BORCHARDS QUARRY ROAD, NY108, OWEN DRIVE, MILLERS STREET, ZWELITSHA DRIVE, SITHANDATU AVENUE, TERMINUS STREET, NY78, NY1, NY109 TO TERMINUS AT HEIDEVELD STATION. RETURN JOURNEY VIA THE SAME ROUTE. ROUTE D - MFULENI - FAURE - FROM MFULENI VIA UNNAMED ROAD THEN ALONG OLD CAPE TOWN - STRAND ROAD AS FAR AS FAURE. RETURN VIA THE SAME ROUTE. KHAYELITSHA - SOMERSET WEST ******* FROM KHAYELITSHA BUS TERMINUS VIA KHAYELITSHA, LINK ROAD TO SITE C (SITE SERVICE CAMP), THROUGH SITE C TO SWARTKLIP ROAD, RIGHT ONTO KUILS RIVER FREEWAY, ONTO N2 TOWARDS SOMERSET WEST, LEFT R44, RIGHT MAIN ROAD, RIGHT CHURCH STREET TO SOMERSET WEST BUS TERMINUS. RETURN OVER THE REVERSE OF THE ABOUT ROUTE. ATLANTIS ****** A) ATLANTIS - SAXONSEA (INTERNAL) FROM C/O STARKE AND C. UYS VIA C UYS, KERRIA STREET, GARDENIA STREET, OVER CHAREL UYS STREET INTO GARDENIA STREET, GROSVENORE, PALMER, MEERMIN, REYGERSDAL, CHAREL UYS, SAMPSON RIGHT AROUND WESFLEUR, ANNA LANE VIA GROSVENOR TO SAXONSEA TERMINUS AND RETURN. B) ATLANTIS - CNR HEIN AND KLIPFONTEIN ROAD, CAPE TOWN METROPOLITAN AREA ** DEPART SAXONSEA TERMINUS, GROSVENOR, ANNA LANE, BRUTUS, CHAREL UYS, REYGERSDAL, MEERMIN, PALMER AVENUE, GROSVENOR INTO GARDENIA, KERRIA,

UYS, DASSENBERG DRIVE, WESTCOAST ROAD, BLAAUWBERG (VIA TABLE VIEW SHOPPING CENTRE), KOEBERG ROAD, (VIA KILLARNEY TERMINUS), MONTAGUE DRIVE, BOSMANDAM ROAD, N7, VANGUARD DRIVE, KLIPFONTEIN ROAD, HEINS ROAD, LANSDOWNE ROAD, OTTERY ROAD, LONEDOWN ROAD, STONELANDS ROADS, SURREN ROAD, HANOVER PARK TERMINUS AND RETURN. C) ATLANTIS (WESFLEUR) - MAMRE AND RETURN FROM A.D.E. VIA WILLIAM GOURLAY, CHARLES PIERS, NIEL HARE ROAD, JOHN VAN NIEKERK STREET, CHAREL UYS DRIVE, CHRISTOPHER STARKE, CHAREL UYS DRIVE, OLD MAMRE/DARLING ROAD, MAMRE MAIN ROAD, AROUND TRAFFIC CIRCLE, ENON ROAD, PARADISE ROAD, SILVERSTREAM ROAD, TO CNR. OLD MAMRE/DARLING ROAD AND RETURN. D) ATLANTIS (WESFLEUR) - MALMESBURY AND RETURN ***** FROM A.D.E. VIA WILLIAM GOURLAY, CHARLES PIERS, NIEL HARE ROAD, JOHN VAN NIEKERK STREET, CHAREL UYS, JOHAN VAN NIEKERK STREET, CHRISTOPHER STARKE, CHAREL UYS, MELKBOS STREET (ATLANTIS INDUSTRIA), KLEIN DASSENBERG DRIVE, Ν7 TOWARDS KALBASKRAAL ROAD, ONTO KALBASKRAAL ROAD, N7, ABBOTSDALE ROAD, DISIA STREET, ACACIA STREET, JAKARANDA STREET, ACRELAAN, FRAISIA STREET, GARDENIA STREET, HIVICUS STREET, LEEUBEKKIE STREET, HANEKOM STREET, GARDENIA STREET, IRIS STREET, JAKARANDA STREET, ZAMIA STRAAT, MALMESBURY TERMINUS AND RETURN. TO AND FROM MITCHELLS PLAIN ***** A) MITCHELLS PLAIN - NYANGA STATION FROM THE TERMINUS IN MITCHELLS PLAIN (TOWN CENTRE), EISLEBEN ROAD OR WELTEVREDEN ROAD, LANSDOWNE ROAD, DUINEFONTEIN ROAD, NYANGA STATION AND RETURN. B) MITCHELLS PLAIN - MANNENBERG TERMINUS ***** MITCHELLS PLAIN TERMINUS (TOWN CENTRE), EISLEBEN ROAD OR WELTEVREDEN ROAD. LANSDOWNE ROAD, VYGEKRAAL STREET, MANENBERG TERMINUS AND RETURN. C) MITCHELLS PLAIN - BLUE WATERS HOLIDAY RESORT FROM TERMINUS IN MITCHELLS PLAIN (TOWN CENTRE), VIA SWARTKLIP ROAD TO THE MUNICIPAL OFFICE IN BLUE WATERS HOLIDAY RESORT AND RETURN. D) MITCHELLS PLAIN - SWARTKLIP INDUSTRIA FROM TERMINUS IN MITCHELLS PLAIN (TOWN CENTRE) VIA MORGENSTER TO THE TERMINUS AT SWARTKLIP INDUSTRIA AREA AND RETURN. E) MITCHELLS PLAIN - CROSSROADS ***** FROM TERMINUS IN MITCHELLS PLAIN (TOWN CENTRE) VIA EISLEBEN ROAD TO TERMINUS IN CROSSROADS AND RETURN. F) MITCHELLS PLAIN TERMINUS - MITCHELLS PLAIN RAILWAY STATION BETWEEN TERMINUS IN MITCHELLS PLAIN (TOWN CENTRE) AND THE RAILWAY STATION IN MITCHELLS PLAIN AND RETURN. G) MITCHELLS PLAIN INTERNAL ROUTE

********** LENTEGEUR STATION BUS TERMINUS, LAVENDER ROAD, MERRYDALE ROAD, SNAPDRAGON ROAD, EISLEBEN ROAD, EROS WAY, MITCHELL AVENUE, MORGENSTER ROAD, WESTGATE MALL, MORGENSTER ROAD, DAGBREEK STREET, PARK ROAD, THE CEDARS, WELTEVREDEN, SPINE ROAD, CARAVELLE ROAD, MERRYDALE ROAD, SPINE ROAD, KATDORING STREET 6TH AVENUE 7TH AVENUE, TOWN CENTRE TERMINUS AND RETURN. H) STRANDFONTEIN - BUCK ROAD TERMINUS ********************************** FROM STRANDFONTEIN (SUBURB OF MITCHELLS PLAIN) VIA STRANDFONTEIN ROAD, FIFTH AVENUE TO BUCK ROAD TERMINUS AND RETURN. I) STRANDFONTEIN - HANOVER PARK TERMINUS FROM STRANDFONTEIN (SUBURB OF MITCHELLS PLAIN) VIA STRANDFONTEIN ROAD, WETTON CIRCLE, LANSDOWNE ROAD TO HANOVER PARK TERMINUS AND RETURN TO STRANDFONTEIN. J) STRANDFONTEIN - MUIZENBERG ****** FROM STRANDFONTEIN (SUBURB OF MITCHELLS PLAIN) VIA BADEN POWELL DRIVE, ROYAL ROAD, BEACH ROAD TO ATLANTIC ROAD TERMINUS, MUIZENBERG AND RETURN VIA THE SAME ROUTE. K) MITCHELLS PLAIN - ATHLONE INDUSTRIA FROM MITCHELLS PLAIN (TOWN CENTRE) VIA WELTEVREDEN ROAD, LANSDOWNE ROAD, VANGUARD DRIVE, NEW TURFHALL ROAD, DAVID STREET, NOLL STREET, ANGELA STREET AND CLAUDE STREET TO ATHLONE INDUSTRIA AND RETURN VIA THE SAME ROUTE. THE FOLLOWING CONDITIONS ARE IMPOSED ON THIS OPERATING LICENCE IN RESPECT OF SCHEDULED BUS SERVICES. THE OPERATING LICENCE IS ISSUED FOR A PERIOD OF FIVE YEARS OR UNTIL THE CURRENT INTERIM CONTRACT IS REPLACED BY A NEGOTIATED CONTRACT (ENTERED INTO BETWEEN THE CITY OF CAPE TOWN AND THE GOLDEN ARROW BUS SERVICES) AS CONTEMPLATED IN SECTION 41 OF THE NATIONAL LAND TRANSPORT ACT (ACT 5 OF 2009), WHICHEVER OCCURS FIRST. WHERE THE INTERIM CONTRACT BETWEEN THE PROVINCIAL GOVERNMENT AND THE OPERATING LICENCE HOLDER (INCLUDING ALL ADDENDUMS TO THIS CONTRACT) IS TERMINATED, THE OPERATING LICENCE WILL BE CANCELLED SUMMARILY. WHERE THE INTERIM CONTRACT IS AMENDED SO AS TO CHANGE THE AUTHORITY CONVEYED BY THE OPERATING LICENCE, OR TO EXTEND THE DURATION OF THE CONTRACT, THE PROVINCIAL REGULATORY ENTITY MUST AMEND THE OPERATING LICENCE ACCORDINGLY. THE SERVICE TO WHICH THE OPERATING LICENCE RELATES MUST BE PROVIDED IN ACCORDANCE WITH THE VEHICLE OPERATOR AGREEMENT ENTERED INTO BETWEEN THE PROVINCIAL GOVERNMENT AND THE OPERATING LICENCE HOLDER. CHARTER SERVICE ******** 1.FROM POINTS WITHIN A RADIUS OF 20 KM FROM THE OPERATOR'S PLACE OF BUSINESS AT CHRISTOPHER STARK ROAD, ATLANTIS TO PLACES SITUATED WITHIN AN AREA WITH A RADIUS OF 240 KILOMETRES AND RETURN. 2. FROM POINTS WITHIN A RADIUS OF 67 KM FROM THE OPERATOR'S PLACE OF BUSINESS AT 103 BOFORS CIRCLE, EPPING INDUSTRIA TO PLACES SITUATED WITHIN AN AREA WITH A RADIUS OF 240 KILOMETRES AND RETURN. 3. FROM POINTS WITHIN THE MAGISTERIAL DISTRICTS OF BELLVILLE, CAPE TOWN, SIMONSTOWN, WYNBERG, GOODWOOD, KUILS RIVER AND BRACKENFELL TO PLACES SITUATED WITHIN AN AREA WITH A RADIUS OF 240 KILOMETRES AND RETURN

4. FROM POINTS WITHIN A RADIUS OF 20KM FROM MAMRE TO PLACES SITUATED WITHIN AN AREA WITH A RADIUS OF 240 KILOMETRES AND RETURN. CONVEYANCE BY TENDER OR CONTRACT: ***** CONVEYANCE UNDERTAKEN AS AND WHEN REQUIRED - THE CONVEYANCE BY CONTRACT OR AGREEMENT WITH ANY INDUSTRIAL OR COMMERCIAL CONCERN ON THE FOLLOWING ROUTES: (A) WITHIN THE MAGISTERIAL DISTRICT OF THE CAPE, BELLVILLE, WYNBERG, GOODWOOD, KUILS RIVER AND SIMONSTOWN OF THE EMPLOYEES IN THE EMPLOY OF SUCH CONCERN BETWEEN RESIDENTIAL AREA AND PLACE OF EMPLOYMENT WITHIN THE MAGISTERIAL DISTRICTS OF THE CAPE, BELLVILLE, WYNBERG, GOODWOOD, KUILS RIVER AND SIMONSTOWN ALONG ANY EXISTING BUS ROUTE OPERATED BY THE HOLDER OR ALONG ANY COMBINATION OF SUCH ROUTES WITH A DEVIATION FROM OR TO POINTS SITUATED ON EXISTING BUS ROUTES TO OR FROM POINTS SITUATED WITHIN A RADIUS OF 3 KM FROM SUCH ROUTES AND RETURN. TIMETABLE: AS AND WHEN REQUIRED. SCALE OF CHARGES: AS CONTRACTED (B) PERSONS ATTENDING SOCIAL FUNCTIONS OR OTHER PLACES OF AMUSEMENT OR SIGHTSEEING TOURS TO PLACES OF INTEREST OR ATTENDING PICNICS AND SPORTS. FROM ANY PLACE SITUATED NOT MORE THAN 2KM FROM ANY OTHER PLACE SITUATED NOT MORE THAN 2 KM FROM AN EXISTING AUTHORISED ROUTE OF THE HOLDER. (C) PERSONS ATTENDING HOSPITALS OR CLINICS FOR THE PURPOSE OF RECEIVING MEDICAL TREATMENT OR UNDERGOING MEDICAL EXAMINATIONS FROM ANY PLACE SITUATED NOT MORE THAN 2 KM FROM ANY EXISTING AUTHORISED ROUTE OR THE HOLDER TO HOSPITALS OR CLINICS SITUATED NOT MORE THAN 2KM FROM AN EXISTING AUTHORISED ROUTE OF THE HOLDER AND RETURN. GENERIC CONDITIONS IMPOSED ON THIS OPERATING LICENCE IN TERMS OF SECTION 57(5) OF THE NLTA 5/2009: A).THAT THE SERVICE AUTHORIZED BY THE OPERATING LICENCE IS PROVIDED WITH Α VEHICLE THAT IS AT ALL TIMES COMPLIANT WITH THE CONDITIONS OF THE NATIONAL ROAD TRAFFIC ACT (93 OF 1996) AND THE NATIONAL LAND TRANSPORT ACT (ACT 5 OF 2009). B).THAT THE SERVICE AUTHORIZED BY THE OPERATING LICENCES IS AT ALL TIMES PROVIDED IN A MANNER THAT IS SAFE FOR PASSENGERS AND THAT PASSENGERS ARE AΤ ALL TIMES TREATED WITH RESPECT AND DIGNITY. C).THAT THE OPERATING LICENCE ONLY BE USED IN RESPECT OF THE VEHICLE SPECIFIED THEREIN. D).THE OPERATOR MUST ENSURE THAT THE DRIVER OF THE VEHICLE SPECIFIED IN THE OPERATING LICENCE IS PROPERLY LICENCED AND HOLD THE REQUIRED PROFESSIONAL DRIVING PERMIT (PRDP). E). THAT THE OPERATOR AND HIS OR HER AUTHORISED EMPLOYEES ALWAYS MAINTAIN GOOD RELATIONS WITH THE GOVERNMENT DEPARTMENTS. F). THE OPERATOR OR HIS OR HER AUTHORISED EMPLOYEES MAY NOT THREATEN OR INTIMIDATE ANY PERSON OR FELLOW OPERATORS. G).WHERE THE OPERATOR OR HIS OR HER AUTHORISED EMPLOYEES IS INVOLVED IN

VIOLENT CONFRONTATIONS, THE OPERATING LICENCE WILL BE SUMMARILY CANCELLED USING THE PROVISIONS OF SECTION 79 OF THE NLTA. H). THE OPERATOR AND HIS OR HER AUTHORISED EMPLOYEES MAY NOT DISRUPT ANY GOVERNMENT MEETINGS. I).THE VEHICLE SPECIFIED IN THIS OPERATING LICENCE IS REGISTERED IN THE NAME OF THE OPERATING LICENCE HOLDER J).A DUPLICATE ORIGINAL OPERATING LICENCE MARKED "FOR THE FILE" HAS BEEN ISSUED FOR THE SAME VEHICLE. THE SERIAL NUMBER OF THIS FACE VALUE DOCUMENT IS 3440602. THIS DUPLICATE DOCUMENT MUST BE KEPT IN A SAFE PLACE BY THE OPERATOR (NOT IN THE VEHICLE) AND CANNOT BE USED TO PROVIDE ANY FORM OF PUBLIC TRANSPORT SERVICE. K.WHERE THE ORIGINAL OPERATING LICENCE "MARKED FOR THE VEHICLE" IS LOST OR DAMAGED, THE HOLDER MUST IMMEDIATELY APPLY FOR A DUPLICATE OPERATING LICENCE. THE DUPLICATE ORIGINAL OPERATING LICENCE MARKED "FOR THE FILE" MAY HOWEVER BE USED BY THE OPERATOR DURING COURT CASES TO SHOW THAT THE VEHICLE IS LINKED TO A VALID OPERATING LICENCE. L).WHERE THE DUPLICATE ORIGINAL OPERATING LICENCE MARKED "FOR THE FILE" IS USED TO PROVIDE A PUBLIC TRANSPORT SERVICE WITH A VEHICLE NOT SPECIFIED THEREIN (DIFFERENT REGISTRATION, CHASSIS OR ENGINE NUMBER), THE OPERATING LICENCE WILL BE SUMMARILY WITHDRAWN USING THE PROVISIONS OF SECTION 79 OF THE NATIONAL LAND TRANSPORT ACT (ACT NO.5 OF 2009). IN SUCH CASES, THE OPERATOR WILL HAVE TO SURRENDER BOTH ORIGINAL OPERATING LICENCES AS WELL AS DISTINGUISHING MARKS RELATING TO THE SERVICE. OP.8246959. (2) G.A.B.S. (PTY) LTD ID NO 920123407. (3) DISTRICT: GANYESA. POSTAL ADDRESS: P.O. BOX 1795, CAPE TOWN, 8000. (4) NEW APPLICATION. (5) 1 X 91 PASSENGERS. (6) THE CONVEYANCE OF PERSONS ON A PARTICULAR BUS ROUTE. (7) AUTHORITY: BUS ROUTES: ******** PASSENGERS AND THEIR PERSONAL EFFECTS, LUGGAGE AND PARCELS WITHIN THE MAGISTERIAL DISTRICTS OF THE CAPE, WYNBERG, BELLVILLE, SIMONSTOWN, GOODWOOD AND KUILSRIVER AND PASSENGERS AND THEIR PERSONAL EFFECTS, LUGGAGE AND PARCELS OVER THE FOLLOWING ROUTES CITY - BLOUBERG - MELKBOSSTRAND - FROM RIEBEECK STREET, ADDERLEY STREET, HEERENGRACHT, HERTZOG BOULEVARD, PIROW STREET, NATIONAL ROAD, MARINE DRIVE. PAARDEN ISLAND ROAD, CARLISLE STREET, NEPTUNE STREET, SERVICE ROAD, SECTION STREET, KOEBERG ROAD TO KILLARNEY, THEN BLOUBERG MAIN ROAD, OTTO DU PLESSIS DRIVE, SIR DAVID BAIRD DRIVE, BLOUBERG, THEN ALONG SIR BAIRD DRIVE, OTTO DU PLESSIS DRIVE, 11TH AVENUE (MELKBOSSTRAND), MOSTERT STREET, TO TERMINUS ΤN 6TH AVENUE: RETURNING VIA 6TH AVENUE, OTTO DU PLESSIS DRIVE, THEN SAME ROUTE AS FAR AS HEERENGRACHT, HANS STRIJDOM AVENUE, LONG STREET TO RIEBEECK STREET. SCOTTSDENE (KRAAIFONTEIN) - HOCROFT FARM - DURBANVILLE

FROM SCOTTSDENE (KRAAIFONTEIN) ALONG THE OLD PAARL ROAD LEFT INTO AND ALONG THE FISANTEKRAAL - AGTER PAARL ROAD THEN LEFT INTO AND ALONG THE MALMESBURY - DURBANVILLE ROAD TO A TERMINAL POINT IN DURBANVILLE. RETURN VIA THE SAME ROUTE . BELLVILLE STATION - KRAAIFONTEIN - SCOTTSDENE AND DE NOVO FROM BLANCKENBERG STREET AND/OR CHARL MALAN STREET ALONG RAILWAY STREET, WILSHAMER STREET, CHARL MALAN STREET, DURBAN STREET, VOORTREKKER ROAD, OLD PAARL ROAD, AS FAR AS DE NOVO - RETURNING VIA OLD PAARL ROAD, VOORTREKKER ROAD, DURBAN STREET, RAILWAY STREET, BLANCKENBERG STREET AND WILSHAMMER STREET TO CHARL MALAN STREET. BELLVILLE STATION - BLACKHEATH - LAYMORE FARM FROM BELLVILLE STATION, VIA SOUTH STREET, BLANCKENBERG STREET, WILSHAMMER STREET, CHARL MALAN STREET, VOORTREKKER ROAD, STRAND ROAD, STATION ROAD TΟ KUILS RIVER STATION, RETURNING TO STRAND ROAD AND CONTINUING AS FAR AS: A. JUNCTION OF WIMBLEDON ROAD, THEN ALONG WIMBLEDON ROAD TO B.M.C. MOTOR COMPANY WORKS, RETURNING VIA SAME ROUTE TO BELLVILLE STATION. B. LAYMORE FARM, RETURNING VIA SAME ROUTE TO BELLVILLE STATION. EERSTE RIVER - KLEINVLEI FROM EERSTE RIVER STATION VIA THE STRAND ROAD THEN ALONG KLEINVLEI STREET AND KEEROM STREET TO A POINT AT THE END OF THE EXISTING KEEROM STREET NEAR ITS INTERSECTION WITH PROTEA AVENUE. RETURN VIA THE SAME ROUTE TO EERSTE RIVER STATION. MOWBRAY - CALTEX REFINERY - POTSDAM ************ FROM MOWBRAY VIA DURBAN ROAD, KLIPFONTEIN ROAD, ATHLONE, KLIPFONTEIN ROAD, VANGUARD DRIVE, GUNNERS CIRCLE, VANGUARD DRIVE AND BOUNDARY ROAD AND MALMESBURY NATIONAL ROAD (N7), TO CALTEX (AFRICA) LIMITED REFINERY AND POTSDAM. KILLARNEY - NUCLEAR POWER STATION AT DUINEFONTEIN FROM THE CAMBRIDGE HOTEL, MILNERTON VIA KOEBERG ROAD TO KILLARNEY THEN VIA BLOUBERG MAIN ROAD, OTTO DU PLESSIS DRIVE, SIR DAVID BAIRD DRIVE, BLOUBERG THEN ALONG SIR DAVID BAIRD DRIVE, OTTO DU PLESSIS DRIVE, 11TH AVENUE (MELKBOSSTRAND) MOSTERT STREET AS FAR AS MELKBOSSTRAND TERMINUS IN 6TH AVENUE THEN ALONG THE DUINEFONTEIN ROAD AS FAR AS THE NUCLEAR POWER STATION AT DUINEFONTEIN. RETURN VIA THE SAME ROUTE. HANOVER PARK - FIRGROVE (DIRECT) ****************************** FROM FIRGROVE STATION ROAD, INTO VOORTREKKER ROAD PASS FAURE STATION, LEFT INTO THE STELLENBOSCH NATIONAL ROAD, RIGHT INTO OLD STRAND ROAD, LEFT INTO THE KUILS RIVER NATIONAL ROAD, RIGHT INTO THE SWARTKLIP ROAD, OVER THE RAILWAY CROSSING TO CROSSROADS AT PHILIPPI. ALONG LANSDOWNE ROAD INTO HANOVER PARK AVENUE, SURRAN ROAD, STONELANDS ROAD, LONSTON ROAD, TO A

TERMINAL POINT IN LANSPORT ROAD, HANOVER PARK TERMINUS. RETURN VIA THE SAME ROUTE. FIRGROVE - HANOVER PARK (VIA COAST ROAD) *********************************** FROM FIRGROVE STATION VIA OLD STRAND ROAD LEFT INTO AND ALONG STELLENBOSCH ROAD OVER NATIONAL ROAD (N2) BRIDGE INTO THE COASTAL ROAD (BADEN POWELL DRIVE) RIGHT INTO AND ALONG SWARTKLIP ROAD LEFT INTO LANSDOWNE ROAD RIGHT INTO HEIN ROAD LEFT INTO LANSDOWNE ROAD AS FAR AS HANOVER PARK TERMINUS. RETURN VIA THE SAME ROUTE. DASSENBERG - KILLARNEY FROM DASSENBERG - SIDING AND CHATSWORTH ALONG THE LOCAL ROAD TO ITS INTERSECTION WITH CAPE TOWN/MALMESBURY NATIONAL ROAD (N7) ALONG THE NATIONAL ROAD TO ITS INTERSECTION WITHIN THE ROAD LEADING TO POTSDAM. THROUGH POTSDAM TO AN INTERCHANGE POINT AT KILLARNEY. RETURN VIA SAME ROUTE. KILLARNEY - HANOVER PARK ****************** FROM KILLARNEY VIA KOEBERG ROAD, PLATTERKLOOF ROAD, MALMESBURY NATIONAL ROAD (N7), VANGUARD DRIVE, HEIN ROAD AND LANSDOWNE ROAD TO HANOVER PARK TERMINUS. RETURN VIA SAME ROUTE. DASSENBERG SIDING - CAPE TOWN VIA NATIONAL ROAD FROM DASSENBERG SIDING VIA CHATSWORTH AND GROENRIVIER ONTO AND ALONG THE NATIONAL ROAD (N7), KOEBERG ROAD, VOORTREKKER ROAD, ALBERT ROAD, RUSSEL STREET, SIR LOWRY ROAD, PIROW STREET OVER PIROW BRIDGE TO TERMINAL POINT ON THE CAPE TOWN GOLDEN ACRE. RETURN VIA THE SAME ROUTE, SUBJECT TO THE CONDITION THAT ON THE FORWARD JOURNEY TO CAPE TOWN NO PASSENGERS BE PICKED UP ALONG THE NATIONAL ROAD (N7) AND ON THE RETURN JOURNEY FROM CAPE TOWN NO PASSENGERS BE SET DOWN ALONG THE NATIONAL ROAD (N7). MALMESBURY ROUTE DESCRIPTION: ***** A) MALMESBURY VIA ABBOTSDALE/KILLARNEY - CAPE TOWN DEPART MALMESBURY TERMINUS IN ZAMIA STREET, LEFT JAKARANDA, LEFT UNKNOWN STREET, LEFT IRIS, RIGHT GARDENIA, RIGHT HANEKOM, LEFT LEEUBEKKIE, LEFT HIVICUS, RIGHT GARDENIA, LEFT FRAISIA, LEFT ACRELAAN, RIGHT JAKARANDA, RIGHT ACACIA, LEFT DISIA, RIGHT ABBOTSDALE ROAD, LEFT N7, RIGHT POTSDAM, KOEBERG ROAD, (VIA KILLARNEY) KOEBERG ROAD, RIGHT VOORTREKKER ROAD, RIGHT AROUND SALT RIVER TRAFFIC CIRCLE INTO ALBERT ROAD, NEWMARKET ROAD, STRAND STREET EXT., LEFT BUITEKANT STREET TO CAPE TOWN, GOLDEN ACRE. B) CAPE TOWN - MALOMESBURY VIA KILLARNEY/ABBOTSDALE DEPART FROM CAPE GOLDEN ACRE, TO BUITEKANT STREET RIGHT STRAND STREET EXT, NEWMARKET ROAD, ALBERT ROAD, INTO SALT RIVER TRAFFIC CIRCLE ARUND LEFT VOORTREKKER ROAD, LEFT KOEBERG ROAD (VIA KILLARNEY) KOEBERG ROAD, POTSDAM, LEFT N7 RIGHT ABBOTDALE ROAD, LEFT DISIA, RIGHT ACACIA, LEFT JAKARANDA, LEFT ACRELAAN RIGHT FRAISIA RIGHT GARDENIA LEFT HIVICUS, RIGHT LEEUBEKKIE RIGHT HANEKOM LEFT GARDENIA, LEFT IRIS, RIGHT UNKNOWN STREET, RIGHT JAKARANDA, RIGHT ZAMIA STREET, TO MALMESBURY TERM. C) CAPE TOWN - WESBANK (MALMESBURY) VIA KILLARNEY/ABBOTSDALE

DEPART FROM CAPE TOWN TO BUITEKANT STREET RIGHT, RIGHT STRAND STREET EXT., NEWMARKET ROAD, ALBERT ROAD, INTO SALT RIVER TRAFFIC CIRCLE AROUND LEFT VOORTREKKER ROAD, LEFT KOEBERG (VIA KILLARNEY) KOEBERG ROAD, POTSDAM, LEFT N7 RIGHT ABBOTSDALE ROAD, LEFT DISIA, RIGHT ACACIA, LEFT JAKARANDA, LEFT ACRELAAN, RIGHT FRAISIA, RIGHT GARDENIA, LEFT HIVICUS, RIGHT LEEUBEKKIE, RIGHT HANEKOM, LEFT GARDENIA, LEFT IRIS, RIGHT UNKNOWN STREET, RIGHT JAKARANDA, RIGHT ZAMIA STREET, IN VIA MALMESBURY TERM VIA IRIS ROAD, ALPHA, RIGHT MYRTLE ROAD, RIGHT THEN WESTBANK PARKING AREA. D) WESBANK (MALMESBURY) - CAPE TOWN VIA ABBOTSDALE/KILLARNEY DEPART FROM WESBANK PARKING AREA, THEN LEFT MYRTLE ROAD, RIGHT ALPHA, IRIS ROAD VIA MALMESBURY TERMINUS IN ZAMIA STREET, LEFT JAKARANDA, LEFT UNKNOWN STREET, LEFT IRIS, RIGHT GARDENIA, RIGHT HANEKOM, LEFT LEEUBEKKIE, LEFT HIVICUS, RIGHT GARDENIA, LEFT FRAISIA, LEFT ACRELAAN, RIGHT JAKARANDA, RIGHT ACACIA, LEFT DISIA, RIGHT ABBOTSDALE ROAD, LEFT N7, RIGHT POTSDAM, KOEBERG ROAD, (VIA KILLLARNEY) KOEBERG ROAD, RIGHT VOORTREKKER ROAD, RIGHT AROUND SALT RIVER TRAFFIC CIRCLE INTO ALBERT ROAD, NEWMARKET ROAD, STRAND STREET EXT., LEFT BUITEKANT STREET TO CAPE TOWN GOLDEN ACRE. E) MALMESBURY - A.D.E. VIA ABBOTSDALE/KALBASKRAAL/ATLANTIS IND DEPART MALMESBURY TERMINUS IN ZAMIA STREET, LEFT JAKARANDA, LEFT UNKNOWN STREET, LEFT IRIS, RIGHT GARDENIA, RIGHT HANEKOM, LEFT LEEUBEKKIE, LEFT HIVICUS, RIGHT GARDENIA, LEFT FRAISIA, LEFT ACRELAAN, RIGHT JAKARANDA, RIGHT ACACIA, LEFT DISIA, RIGHT ABBOTSDALE ROAD, LEFT N7, LEFT INTO KALBASKRAAL ROAD, THEN RETURN VIA KALBASKRAAL ROAD TOWARDS N7, THEN TURN LEFT ONTO N7, RIGHT KLEIN DASSENBERG DRIVE, RIGHT MELKBOS (ATLANTIS IND), LEFT CHRISTOPHER STARKE, THEN ACROSS CHAREL UYS INTO CHRISTOPHER STARKE, LEFT JOHN VAN NIEKERK, THEN OVER CHAREL UYS INTO JOHAN VAN NIEKERK, THEN RIGHT NEIL HARE, RIGHT CHARLES PIERS, RIGHT VIA WILLIAM GOURLAY TO A.D.E. F) A.D.E. MALMESBURY VIA ATLANTIS IND/KALBASKRAAL/ABBOTSDALE DEPART FROM A.D.E. TO GOURLAY WILLIAM VIA LEFT CHARLES PIERS, LEFT NEIL HARE, THEN LEFT JOHN VAN NIEKERK, INTO CHAREL UYS, THEN OVER JOHAN VAN NIEKERK, CHRISTOPHER STARKE, INTO CHAREL UYS, THEN CHRISTOPHER STARKE, RIGHT (ATLANTIS IND) MELKBOS LEFT KLEIN DASSENBERG DRIVE, LEFT N7 ONTO TURN RIGHT N7 RIGHT TOWARDS KALBASKRAAL ROAD, VIA THEN RETURN RIGHT ABBOTSDALE ROAD, LEFT DISIA, RIGHT ACACIA, LEFT JAKARANDA, LEFT ACRELAAN, RIGHT FRAISIA, RIGHT GARDENIA, LEFT HIVICUS, RIGHT LEEUBEKKIE RIGHT HANEKOM, LEFT GARDENIA, LEFT IRIS, RIGHT UNKNOWN STREET, JAKARANDA, RIGHT ZAMIA STREET, TO MALMESBURY TERM. G) MALMESBURY VIA ABBOTSDALE/KALBASKRAAL/KILLARNEY - CAPE TOWN DEPART MALMESBURY TERMINUS IN ZAMIA STREET, LEFT JAKARANDA, LEFT UNKNOWN STREET, LEFT IRIS, RIGHT GARDENIA, RIGHT HANEKOM, GARDENIA, RIGHT HANEKOM, LEFT LEEUBEKKIE, LEFT HIVICUS, RIGHT GARDENIA, LEFT FRAISIA, LEFT ACRELAAN, RIGHT JAKARANDA, RIGHT ACACIA, LEFT DISIA, RIGHT ABBOTSDALE ROAD, LEFT Ν7, RIGHT POTSDAM, KOEBERG ROAD, (VIA KILLARNEY) KOEBERG ROAD, RIGHT

VOORTREKKER ROAD, RIGHT AROUND SALT RIVER TRAFFIC CIRCLE INTO ALBERT ROAD, NEWMARKET ROAD, STRAND STREET EXT., LEFT BUITEKANT STREET TO CAPE TOWN GOLDEN ACRE. H) CAPE TOWN - MALMESBURY VIA KILLARNEY / KALBASKRAAL / ABBOTSDALE DEPART FROM CAPE TOWN GOLDEN ACRE TO BUITEKANT STREET, RIGHT STRAND STREET, EXT NEWMARKET ROAD, ALBERT ROAD, INTO SALT RIVER TRAFFIC CIRCLE AROUND LEFT VOORTREKKER ROAD, LEFT KOEBERG ROAD, (VIA KILLARNEY) KOEBERG ROAD, POTSDAM LEFT N7 RIGHT ABBOTSDALE ROAD, LEFT DISIA LEFT JARKANDA, RIGHT ACRELAAN, RIGHT FRAISIA, RIGHT GARDENIA LEFT HIVICUS, RIGHT LEEUBEKKIE, RIGHT HANEKOM, LEFT GARDENIA, LEFT IRIS RIGHT UNKNOWN STREET, RIGHT JAKARANDA, RIGHT ZAMIA STREET, TO MALMESBURY TERM. I) MALMESBURY - PHILIDELHIA ***** DEPART MALMESBURY TERMINUS VIA MALMESBURY MAIN ROAD, LEFT OLD MAMRE/DARLING ROAD, LEFT PHILAPDELPHIA ROAD TO PHILADELPHIA TERMINUS. J) PHILADELPHIA - MALMESBURY DEPART FROM RIGHT PHILAPDELPHIA ROAD TO PHILADELPHIA TERMINUS, RIGHT OLD MAMRE/DARLING ROAD, MALMESBURY TERMINUS VIA MALMESBURY MAIN ROAD. K) MALMESBURY - DASSENBERG VIA ABBOTSDALE/KALBASKRAAL DEPART MALMESBURY TERMINUS IN ZAMIA STREET, LEFT JAKARANDA, LEFT UNKNOWN STREET, LEFT IRIS, RIGHT GARDENIA, RIGHT HANEKOM, LEFT LEEUBEKKIE, LEFT HIVICUS, RIGHT GARDENIA, LEFT FRAISIA, LEFT ACRELAAN, RIGHT JAKARANDA, RIGHT ACACIA, LEFT DISIA, RIGHT ABBOTSDALE ROAD, RIGHT N7 LEFT DASSENBERG MAIN ROAD TO DASSENBERG TERMINUS L) DASSENBERG - MALMESBURY DEPART FROM DASSENBERG TERM TO DASSEBERG MAIN ROAD, RIGHT DARLING ROAD/OLD MAMRE INTO MALMESBURY ROAD, VIA MALMESBURY. M) MALMESBURY - DASSENBERG DEPART MALMESBURY TERMINUS VIA MALMESBURY ROAD LEFT INTO OLD MAMRE/DARLING ROAD, LEFT DASSENBERG MAIN ROAD TO DASSENBERG TERMINUS. N) CHATSWORTH VIA DASSENBERG - MALMESBURY DEPART CHATSWORTH TERMINUS IN QUEENS ROAD, LEFT HUDSONSEN ROAD, RIGHT 1ST AVENUE, LEFT MALMESBURY ROAD, RIGHT LINKS, RIGHT MOUNTVIEW ROAD, RIGHT 2ND AVENUE, LEFT ABBOT STREET, RIGHT 5TH AVENUE INTO CHATSWORTH MAIN ROAD, LEFT DASSENBERG MAIN ROAD, LEFT N7, VIA MALMESBURY ROAD TO MALMESBURY TERMINUS. O) MALMESBURY - CHATSWORTH VIA DASSENBERG DEPART FROM MALMESBURY TERMINUS TO MALMESBURY ROAD VIA N7 RIGHT DASSENBERG MAIN ROAD, RIGHT CHARTWORTH MAIN ROAD, INTO 5TH AVENUE, LEFT ABBOT STREET, RIGHT 2ND AVENUE LEFT MOUNTVIEW ROAD LEFT LINKS, LEFT MALMESBURY ROAD,

RIGHT 1ST AVENUE, LEFT HUDSONSEN ROAD, RIGHT QUEENS ROAD, IN CHATWORTH TERM. P) DARLING - MALMESBURY DEPART DARLING TERMINUS IN 17TH AVENUE, LEFT DURBAN ROAD, LEFT CALEDON, RIGHT CHURCH STREET, LEFT INTO OLD MAMRE/DARLING STREET, LEFT MALMESBURY ROAD TO TERMINUS. O) MALMESBURY - DARLING DEPART FROM TERMINUS TO MALMESBURY RIGHT DARLING/OLD MAMRE INTO RIGHT CHURCH STREET LEFT CALEDON, RIGHT DURBAN ROAD, RIGHT 17TH AVENUE DARLING TERMINUS. MALMESBURY - CAPE TOWN NOT MORE THAN 15 RESIDENTS OF MALMESBURY AND KALBASKRAAL AND RESIDENTS OF MALMESBURY, ABBOTSDALE, KALBASKRAAL AND VAN SCHOORSDRIF - EMPLOYED OR AT SCHOOL IN CAPE TOWN AND VICINITY - BETWEEN WESBANK, MALMESBURY AND THE STATION DECK, CAPE TOWN VIA - THE SAME ROUTE. ABBOTSDALE - CAPE TOWN FROM MALMESBURY ALONG NATIONAL ROAD, AS FAR AS ROAD LEADING TO ABBOTSDALE, THEN THROUGH ABBOTSDALE AND KALBASKRAAL BACK INTO AND ALONG THE NATIONAL ROAD, TYGERVALLEY ROAD, KOEBERG ROAD, THROUGH MILNERTON AND BROOKLYN INTO MAITLAND THEN VIA VOORTREKKER ROAD, ALBERT ROAD, RUSSEL STREET, SIR LOWRY ROAD AND PIROW STREET, TO TERMINAL POINT ON THE CAPE TOWN STATION DECK. RETURNING VIA THE SAME ROUTE AS FAR AS THE TERMINAL POINT IN ABBOTSDALE, THEN BACK ONTO AND ALONG THE OLD CAPE TOWN/MALMESBURY ROAD INTO MALMESBURY. PHILADELPHIA - CAPE TOWN ***** FROM MALMESBURY ALONG THE OLD MALMESBURY/CAPE TOWN ROAD AS FAR AS THE ROAD LEADING INTO ABBOTSDALE - RETURNING TO MALMESBURY VIA THE SAME ROUTE AND THEN VIA NATIONAL ROAD, THROUGH PHILADELPHIA TO VAN SCHOORSDRIFT, THEN VIA STEELWATER AND KALKFONTEIN, BACK ONTO AND ALONG THE NATIONAL ROAD AND KOEBERG ROAD, THROUGH MILNERTON INTO MAITLAND, THEN VIA VOORTREKKER ROAD, ALBERT ROAD, RUSSEL STREET, SIR LOWRY ROAD AND PIROW STREET TO TERMINAL POINT ON THE CAPE TOWN STATION DECK. RETURNING VIA THE SAME ROUTE AS FAR AS THE TERMINAL POINT IN ABBOTSDALE THEN BACK ONTO AND ALONG THE NATIONAL ROAD INTO MALMESBURY. KALBASKRAAL - CAPE TOWN FROM MALMESBURY ALONG OLD MALMESBURY/CAPE TOWN ROAD INTO ABBOTSDALE THEN RETURNING TO AND ALONG SAME ROAD THROUGH KALBASKRAAL ONTO AND ALONG THE NATIONAL ROAD, TIGERVALLEY ROAD AND KOEBERG ROAD, THROUGH MILNERTON INTO MAITLAND THEN VIA VOORTREKKER ROAD, ALBERT ROAD, RUSSEL STREET, SIR LOWRY ROAD, PIROW STREET TO TERMINAL POINT ON THE CAPE TOWN STATION DECK. RETURNING VIA THE SAME ROUTE. MALMESBURY - CAPE TOWN (NATIONAL ROAD) FROM MALMESBURY ALONG NATIONAL ROAD AND KOEBERG ROAD, THROUGH MILNERTON INTO MAITLAND THEN VIA VOORTREKKER ROAD, ALBERT ROAD, RUSSEL STREET, SIR LOWRY ROAD, PIROW STREET TO TERMINAL POINT ON THE CAPE TOWN STATION DECK.

RETURN VIA THE SAME ROUTE.

MAMRE - CAPE TOWN (VIA PELLA) -********* FROM MAMRE VIA MAMRE LOCAL ROAD, DARLING ROAD AND MISSION ROAD TO PELLA, BACK ONTO AND ALONG THE DARLING ROAD AND CAPE TOWN/MALMESBURY NATIONAL ROAD, ALONG NATIONAL ROAD AND KOEBERG ROAD THROUGH POTSDAM, KILLARNEY, MILNERTON AND BROOKLYN ONTO VOORTREKKER ROAD, NEWMARKET STREET, RUSSEL STREET, SIR LOWRY ROAD, PIROW STREET, OVER PIROW BRIDGE TO TERMINAL POINT ON CAPE TOWN STATION DECK. RETURN VIA THE SAME ROUTE. MAMRE - CAPE TOWN VIA PELLA, PAARL/CAPE TOWN AND MALMESBURY/CAPE TOWN NATIONAL ROAD: ** FROM MAMRE VIA LOCAL ROAD, DARLING ROAD AND MISSION ROAD INTO PELLA, THEN VIA DARLING ROAD, MALMESBURY/CAPE TOWN NATIONAL ROAD, PAARL/CAPE TOWN NATIONAL ROAD, KOEBERG ROAD, VOORTREKKER ROAD, ALBERT ROAD, NEWMARKET STREET, RUSSEL STREET, SIR LOWRY ROAD, PIROW STREET OVER PIROW BRIDGE TO CAPE TOWN STATION DECK. RETURN VIA THE SAME ROUTE. MAMRE - CAPE TOWN (VIA MELKBOSSTRAND) FROM MAMRE VIA MAMRE LOCAL ROAD AND DARLING ROAD TO ITS INTERSECTION WITH CAPE TOWN/DARLING ROAD, ALONG MELKBOSSTRAND/DARLING ROAD TO MELKBOSSTRAND, THEN ALONG THE COAST ROAD TO BLOUBERGSTRAND, THEN VIA KILLARNEY, MILNERTON AND BROOKLYN ONTO VOORTREKKER ROAD AT MAITLAND, CONTINUING ALONG VOORTREKKER ROAD, ALBERT ROAD, NEWMARKET STREET, RUSSEL STREET, SIR LOWRY ROAD, PIROW STREET OVER PIROW BRIDGE TO TERMINAL POINT ON THE CAPE TOWN STATION DECK. RETURN VIA THE SAME ROUTE. MAMRE - CAPE TOWN (VIA DASSENBERG, CHATSWORTH AND ADDERLEY ROAD) FROM MAMRE VIA SAXONWORLD, CHATSWORTH AND DASSENBERG ONTO NATIONAL ROAD, THEN VIA PHILADELPHIA, ADDERLEY ROAD, DURBANVILLE, BELLVILLE, VOORTREKKER ROAD, ALBERT ROAD, NEWMARKET STREET, RUSSEL STREET, SIR LOWRY ROAD, PIROW STREET OVER PIROW BRIDGE TO TERMINAL POINT ON THE CAPE TOWN STATION DECK. RETURN VIA THE SAME ROUTE. DARLING - MAMRE - CAPE TOWN (VIA PAARDEN EILAND) FROM TERMINAL POINT AT THE ENTRANCE TO THE TOWNSHIP AT DARLING, THROUGH MAMRE ALONG DARLING ROAD TO ITS JUNCTION WITH THE MALMESBURY/CAPE TOWN NATIONAL ROAD, THEN VIA POTSDAM, KILLARNEY, MILNERTON, KOEBERG ROAD, WYATT STREET (PAARDEN EILAND) SECTION STREET, MARINE DRIVE, TABLE BAY BOULEVARD (WOODSTOCK), LOWER CHURCH STREET, NEW MARKET STREET, RUSSEL STREET, SIR LOWRY ROAD, PIROW STREET, PIROW BRIDGE TO TERMINAL POINT ON CAPE TOWN STATION DECK. RETURN VIA THE SAME ROUTE. NYANGA/GUGULETU TO CALTEX REFINERY/POTSDAM FROM NYANGA TERMINUS VIA GUGULETU AND ROADS NY6 AND NY1 TO KLIPFONTEIN ROAD THEN VIA: (A) VANGUARD DRIVE (AND LANGA) AND GUNNERS CIRCLE; AND/OR (B) NYANGA WEST ROAD, BOUNDARY ROAD, VANGUARD DRIVE, MALMESBURY NATIONAL ROAD TO CALTEX (AFRICA) LIMITED REFINERY AND POTSDAM AND RETURN VIA THE SAME ROUTE. MFULENI TO KUILS RIVER STATION VIA BLACKHEATH STATION: ROUTE A:- FROM MFULENI TOWNSHIP VIA UNNAMED ACCESS ROAD. FROM TOWNSHIP, UNNAMED ROAD, UNNAMED ROAD, UNNAMED ROAD, UNNAMED ROAD, UNNAMED ROAD, UNNAMED ROAD, MAIN ROAD, CAMPAGNE STREET, FABRIEK STREET, UNNAMED ROAD,

SAMMY ROAD, STATION ROAD. RETURN VIA THE SAME ROUTE. ROUTE B - MFULENI TO KUILS RIVER STATION VIA NOOIENSFONTEIN ROAD - FROM MFULENI TOWNSHIPS VIA UNNAMED ROAD. FROM TOWNSHIPS, UNNAMED ROAD, NOOIENSFONTEIN ROAD, RAILWAY BRIDGE, DE KUILERN STREET, MURRAY STREET, UNNAMED ROAD, SAMMY ROAD, STATION ROAD. RETURN VIA THE SAME ROUTE. ROUTE C: - MFULENI - NYANGA AND GUGULETU - FROM MFULENI VIA UNNAMED ROAD, THEN ALONG OLD STRAND - CAPE TOWN ROAD TO ITS JUNCTION WITH NATIONAL ROAD N2 AT SWARTKLIP JUNCTION. THEN VIA NATIONAL ROAD N2 AS FAR AS BORCHARDS QUARRY ROAD. THEN ALONG BORCHARDS QUARRY ROAD, NY108, OWEN DRIVE, MILLERS STREET, ZWELITSHA DRIVE, SITHANDATU AVENUE, TERMINUS STREET, NY78, NY1, NY109 TO TERMINUS AT HEIDEVELD STATION. RETURN JOURNEY VIA THE SAME ROUTE. ROUTE D - MFULENI - FAURE - FROM MFULENI VIA UNNAMED ROAD THEN ALONG OLD CAPE TOWN - STRAND ROAD AS FAR AS FAURE. RETURN VIA THE SAME ROUTE. KHAYELITSHA - SOMERSET WEST FROM KHAYELITSHA BUS TERMINUS VIA KHAYELITSHA, LINK ROAD TO SITE C (SITE SERVICE CAMP), THROUGH SITE C TO SWARTKLIP ROAD, RIGHT ONTO KUILS RIVER FREEWAY, ONTO N2 TOWARDS SOMERSET WEST, LEFT R44, RIGHT MAIN ROAD, RIGHT CHURCH STREET TO SOMERSET WEST BUS TERMINUS. RETURN OVER THE REVERSE OF THE ABOUT ROUTE. ATLANTIS ****** A) ATLANTIS - SAXONSEA (INTERNAL) FROM C/O STARKE AND C. UYS VIA C UYS, KERRIA STREET, GARDENIA STREET, OVER CHAREL UYS STREET INTO GARDENIA STREET, GROSVENORE, PALMER, MEERMIN, REYGERSDAL, CHAREL UYS, SAMPSON RIGHT AROUND WESFLEUR, ANNA LANE VIA GROSVENOR TO SAXONSEA TERMINUS AND RETURN. B) ATLANTIS - CNR HEIN AND KLIPFONTEIN ROAD, CAPE TOWN METROPOLITAN AREA ** DEPART SAXONSEA TERMINUS, GROSVENOR, ANNA LANE, BRUTUS, CHAREL UYS, REYGERSDAL, MEERMIN, PALMER AVENUE, GROSVENOR INTO GARDENIA, KERRIA, CHAREL UYS, DASSENBERG DRIVE, WESTCOAST ROAD, BLAAUWBERG (VIA TABLE VIEW SHOPPING CENTRE), KOEBERG ROAD, (VIA KILLARNEY TERMINUS), MONTAGUE DRIVE, BOSMANDAM ROAD, N7, VANGUARD DRIVE, KLIPFONTEIN ROAD, HEINS ROAD, LANSDOWNE ROAD, OTTERY ROAD, LONEDOWN ROAD, STONELANDS ROADS, SURREN ROAD, HANOVER PARK TERMINUS AND RETURN. C) ATLANTIS (WESFLEUR) - MAMRE AND RETURN FROM A.D.E. VIA WILLIAM GOURLAY, CHARLES PIERS, NIEL HARE ROAD, JOHN VAN NIEKERK STREET, CHAREL UYS DRIVE, CHRISTOPHER STARKE, CHAREL UYS DRIVE, OLD MAMRE/DARLING ROAD, MAMRE MAIN ROAD, AROUND TRAFFIC CIRCLE, ENON ROAD, PARADISE ROAD, SILVERSTREAM ROAD, TO CNR. OLD MAMRE/DARLING ROAD AND RETURN. D) ATLANTIS (WESFLEUR) - MALMESBURY AND RETURN FROM A.D.E. VIA WILLIAM GOURLAY, CHARLES PIERS, NIEL HARE ROAD, JOHN VAN NIEKERK STREET, CHAREL UYS, JOHAN VAN NIEKERK STREET, CHRISTOPHER STARKE,

CHAREL UYS, MELKBOS STREET (ATLANTIS INDUSTRIA), KLEIN DASSENBERG DRIVE, Ν7 TOWARDS KALBASKRAAL ROAD, ONTO KALBASKRAAL ROAD, N7, ABBOTSDALE ROAD, DISIA STREET, ACACIA STREET, JAKARANDA STREET, ACRELAAN, FRAISIA STREET, GARDENIA STREET, HIVICUS STREET, LEEUBEKKIE STREET, HANEKOM STREET, GARDENIA STREET, IRIS STREET, JAKARANDA STREET, ZAMIA STRAAT, MALMESBURY TERMINUS AND RETURN. TO AND FROM MITCHELLS PLAIN A) MITCHELLS PLAIN - NYANGA STATION FROM THE TERMINUS IN MITCHELLS PLAIN (TOWN CENTRE), EISLEBEN ROAD OR WELTEVREDEN ROAD, LANSDOWNE ROAD, DUINEFONTEIN ROAD, NYANGA STATION AND RETURN. B) MITCHELLS PLAIN - MANNENBERG TERMINUS MITCHELLS PLAIN TERMINUS (TOWN CENTRE), EISLEBEN ROAD OR WELTEVREDEN ROAD, LANSDOWNE ROAD, VYGEKRAAL STREET, MANENBERG TERMINUS AND RETURN. C) MITCHELLS PLAIN - BLUE WATERS HOLIDAY RESORT FROM TERMINUS IN MITCHELLS PLAIN (TOWN CENTRE), VIA SWARTKLIP ROAD TO THE MUNICIPAL OFFICE IN BLUE WATERS HOLIDAY RESORT AND RETURN. D) MITCHELLS PLAIN - SWARTKLIP INDUSTRIA FROM TERMINUS IN MITCHELLS PLAIN (TOWN CENTRE) VIA MORGENSTER TO THE TERMINUS AT SWARTKLIP INDUSTRIA AREA AND RETURN. E) MITCHELLS PLAIN - CROSSROADS ***** FROM TERMINUS IN MITCHELLS PLAIN (TOWN CENTRE) VIA EISLEBEN ROAD TO TERMINUS IN CROSSROADS AND RETURN. F) MITCHELLS PLAIN TERMINUS - MITCHELLS PLAIN RAILWAY STATION BETWEEN TERMINUS IN MITCHELLS PLAIN (TOWN CENTRE) AND THE RAILWAY STATION IN MITCHELLS PLAIN AND RETURN. G) MITCHELLS PLAIN INTERNAL ROUTE LENTEGEUR STATION BUS TERMINUS, LAVENDER ROAD, MERRYDALE ROAD, SNAPDRAGON ROAD, EISLEBEN ROAD, EROS WAY, MITCHELL AVENUE, MORGENSTER ROAD, WESTGATE MALL, MORGENSTER ROAD, DAGBREEK STREET, PARK ROAD, THE CEDARS, WELTEVREDEN, SPINE ROAD, CARAVELLE ROAD, MERRYDALE ROAD, SPINE ROAD, KATDORING STREET 6TH AVENUE 7TH AVENUE, TOWN CENTRE TERMINUS AND RETURN. H) STRANDFONTEIN - BUCK ROAD TERMINUS FROM STRANDFONTEIN (SUBURB OF MITCHELLS PLAIN) VIA STRANDFONTEIN ROAD, FIFTH AVENUE TO BUCK ROAD TERMINUS AND RETURN. I) STRANDFONTEIN - HANOVER PARK TERMINUS FROM STRANDFONTEIN (SUBURB OF MITCHELLS PLAIN) VIA STRANDFONTEIN ROAD, WETTON CIRCLE, LANSDOWNE ROAD TO HANOVER PARK TERMINUS AND RETURN TO STRANDFONTEIN. J) STRANDFONTEIN - MUIZENBERG FROM STRANDFONTEIN (SUBURB OF MITCHELLS PLAIN) VIA BADEN POWELL DRIVE,

ROYAL ROAD, BEACH ROAD TO ATLANTIC ROAD TERMINUS, MUIZENBERG AND RETURN VTA THE SAME ROUTE. K) MITCHELLS PLAIN - ATHLONE INDUSTRIA FROM MITCHELLS PLAIN (TOWN CENTRE) VIA WELTEVREDEN ROAD, LANSDOWNE ROAD, VANGUARD DRIVE, NEW TURFHALL ROAD, DAVID STREET, NOLL STREET, ANGELA STREET AND CLAUDE STREET TO ATHLONE INDUSTRIA AND RETURN VIA THE SAME ROUTE. THE FOLLOWING CONDITIONS ARE IMPOSED ON THIS OPERATING LICENCE IN RESPECT OF SCHEDULED BUS SERVICES. THE OPERATING LICENCE IS ISSUED FOR A PERIOD OF FIVE YEARS OR UNTIL THE CURRENT INTERIM CONTRACT IS REPLACED BY A NEGOTIATED CONTRACT (ENTERED INTO BETWEEN THE CITY OF CAPE TOWN AND THE GOLDEN ARROW BUS SERVICES) AS CONTEMPLATED IN SECTION 41 OF THE NATIONAL LAND TRANSPORT ACT (ACT 5 OF 2009), WHICHEVER OCCURS FIRST. WHERE THE INTERIM CONTRACT BETWEEN THE PROVINCIAL GOVERNMENT AND THE OPERATING LICENCE HOLDER (INCLUDING ALL ADDENDUMS TO THIS CONTRACT) IS TERMINATED, THE OPERATING LICENCE WILL BE CANCELLED SUMMARILY. WHERE THE INTERIM CONTRACT IS AMENDED SO AS TO CHANGE THE AUTHORITY CONVEYED BY THE OPERATING LICENCE, OR TO EXTEND THE DURATION OF THE CONTRACT, THE PROVINCIAL REGULATORY ENTITY MUST AMEND THE OPERATING LICENCE ACCORDINGLY. THE SERVICE TO WHICH THE OPERATING LICENCE RELATES MUST BE PROVIDED IN ACCORDANCE WITH THE VEHICLE OPERATOR AGREEMENT ENTERED INTO BETWEEN THE PROVINCIAL GOVERNMENT AND THE OPERATING LICENCE HOLDER. CHARTER SERVICE ********* 1. FROM POINTS WITHIN A RADIUS OF 20 KM FROM THE OPERATOR'S PLACE OF BUSINESS AT CHRISTOPHER STARK ROAD, ATLANTIS TO PLACES SITUATED WITHIN AN AREA WITH A RADIUS OF 240 KILOMETRES AND RETURN. 2.FROM POINTS WITHIN A RADIUS OF 67 KM FROM THE OPERATOR'S PLACE OF BUSINESS AT 103 BOFORS CIRCLE, EPPING INDUSTRIA TO PLACES SITUATED WITHIN AN AREA WITH A RADIUS OF 240 KILOMETRES AND RETURN. 3. FROM POINTS WITHIN THE MAGISTERIAL DISTRICTS OF BELLVILLE, CAPE TOWN, SIMONSTOWN, WYNBERG, GOODWOOD, KUILS RIVER AND BRACKENFELL TO PLACES SITUATED WITHIN AN AREA WITH A RADIUS OF 240 KILOMETRES AND RETURN 4. FROM POINTS WITHIN A RADIUS OF 20KM FROM MAMRE TO PLACES SITUATED WITHIN AN AREA WITH A RADIUS OF 240 KILOMETRES AND RETURN. CONVEYANCE BY TENDER OR CONTRACT: CONVEYANCE UNDERTAKEN AS AND WHEN REQUIRED - THE CONVEYANCE BY CONTRACT OR AGREEMENT WITH ANY INDUSTRIAL OR COMMERCIAL CONCERN ON THE FOLLOWING ROUTES: WITHIN THE MAGISTERIAL DISTRICT OF THE CAPE, BELLVILLE, WYNBERG, (A) GOODWOOD, KUILS RIVER AND SIMONSTOWN OF THE EMPLOYEES IN THE EMPLOY OF SUCH CONCERN BETWEEN RESIDENTIAL AREA AND PLACE OF EMPLOYMENT WITHIN THE MAGISTERIAL DISTRICTS OF THE CAPE, BELLVILLE, WYNBERG, GOODWOOD, KUILS RIVER AND SIMONSTOWN ALONG ANY EXISTING BUS ROUTE OPERATED BY THE HOLDER OR ALONG ANY COMBINATION OF SUCH ROUTES WITH A DEVIATION FROM OR TO POINTS SITUATED ON EXISTING BUS ROUTES TO OR FROM POINTS SITUATED WITHIN A RADIUS

OF 3 KM FROM SUCH ROUTES AND RETURN. TIMETABLE: AS AND WHEN REQUIRED. SCALE OF CHARGES: AS CONTRACTED (B) PERSONS ATTENDING SOCIAL FUNCTIONS OR OTHER PLACES OF AMUSEMENT OR SIGHTSEEING TOURS TO PLACES OF INTEREST OR ATTENDING PICNICS AND SPORTS. FROM ANY PLACE SITUATED NOT MORE THAN 2KM FROM ANY OTHER PLACE SITUATED NOT MORE THAN 2 KM FROM AN EXISTING AUTHORISED ROUTE OF THE HOLDER. (C) PERSONS ATTENDING HOSPITALS OR CLINICS FOR THE PURPOSE OF RECEIVING MEDICAL TREATMENT OR UNDERGOING MEDICAL EXAMINATIONS FROM ANY PLACE SITUATED NOT MORE THAN 2 KM FROM ANY EXISTING AUTHORISED ROUTE OR THE HOLDER TO HOSPITALS OR CLINICS SITUATED NOT MORE THAN 2KM FROM AN EXISTING AUTHORISED ROUTE OF THE HOLDER AND RETURN. GENERIC CONDITIONS IMPOSED ON THIS OPERATING LICENCE IN TERMS OF SECTION 57(5) OF THE NLTA 5/2009: A). THAT THE SERVICE AUTHORIZED BY THE OPERATING LICENCE IS PROVIDED WITH Α VEHICLE THAT IS AT ALL TIMES COMPLIANT WITH THE CONDITIONS OF THE NATIONAL ROAD TRAFFIC ACT (93 OF 1996) AND THE NATIONAL LAND TRANSPORT ACT (ACT 5 OF 2009). B). THAT THE SERVICE AUTHORIZED BY THE OPERATING LICENCES IS AT ALL TIMES PROVIDED IN A MANNER THAT IS SAFE FOR PASSENGERS AND THAT PASSENGERS ARE AТ ALL TIMES TREATED WITH RESPECT AND DIGNITY. C).THAT THE OPERATING LICENCE ONLY BE USED IN RESPECT OF THE VEHICLE SPECIFIED THEREIN. D).THE OPERATOR MUST ENSURE THAT THE DRIVER OF THE VEHICLE SPECIFIED IN THE OPERATING LICENCE IS PROPERLY LICENCED AND HOLD THE REQUIRED PROFESSIONAL DRIVING PERMIT (PRDP). E). THAT THE OPERATOR AND HIS OR HER AUTHORISED EMPLOYEES ALWAYS MAINTAIN GOOD RELATIONS WITH THE GOVERNMENT DEPARTMENTS. F). THE OPERATOR OR HIS OR HER AUTHORISED EMPLOYEES MAY NOT THREATEN OR INTIMIDATE ANY PERSON OR FELLOW OPERATORS. G).WHERE THE OPERATOR OR HIS OR HER AUTHORISED EMPLOYEES IS INVOLVED IN VIOLENT CONFRONTATIONS, THE OPERATING LICENCE WILL BE SUMMARILY CANCELLED USING THE PROVISIONS OF SECTION 79 OF THE NLTA. H).THE OPERATOR AND HIS OR HER AUTHORISED EMPLOYEES MAY NOT DISRUPT ANY GOVERNMENT MEETINGS. I).THE VEHICLE SPECIFIED IN THIS OPERATING LICENCE IS REGISTERED IN THE NAME OF THE OPERATING LICENCE HOLDER J).A DUPLICATE ORIGINAL OPERATING LICENCE MARKED "FOR THE FILE" HAS BEEN ISSUED FOR THE SAME VEHICLE. THE SERIAL NUMBER OF THIS FACE VALUE DOCUMENT IS 3440602. THIS DUPLICATE DOCUMENT MUST BE KEPT IN A SAFE PLACE BY THE OPERATOR (NOT IN THE VEHICLE) AND CANNOT BE USED TO PROVIDE ANY FORM OF PUBLIC TRANSPORT SERVICE. K.WHERE THE ORIGINAL OPERATING LICENCE "MARKED FOR THE VEHICLE" IS LOST OR DAMAGED, THE HOLDER MUST IMMEDIATELY APPLY FOR A DUPLICATE OPERATING LICENCE. THE DUPLICATE ORIGINAL OPERATING LICENCE MARKED "FOR THE FILE" MAY HOWEVER BE USED BY THE OPERATOR DURING COURT CASES TO SHOW THAT THE VEHICLE IS LINKED TO A VALID OPERATING LICENCE.

L).WHERE THE DUPLICATE ORIGINAL OPERATING LICENCE MARKED "FOR THE FILE" TS USED TO PROVIDE A PUBLIC TRANSPORT SERVICE WITH A VEHICLE NOT SPECIFIED THEREIN (DIFFERENT REGISTRATION, CHASSIS OR ENGINE NUMBER), THE OPERATING LICENCE WILL BE SUMMARILY WITHDRAWN USING THE PROVISIONS OF SECTION 79 OF THE NATIONAL LAND TRANSPORT ACT (ACT NO.5 OF 2009). IN SUCH CASES, THE OPERATOR WILL HAVE TO SURRENDER BOTH ORIGINAL OPERATING LICENCES AS WELL AS DISTINGUISHING MARKS RELATING TO THE SERVICE. OP.8246960. (2) G.A.B.S. (PTY) LTD ID NO 920123407. (3) DISTRICT: GANYESA. POSTAL ADDRESS: P.O. BOX 1795, CAPE TOWN, 8000. (4) NEW APPLICATION. (5) 1 X 91 PASSENGERS. (6) THE CONVEYANCE OF OTHER. (7) AUTHORITY: BUS ROUTES: ****** PASSENGERS AND THEIR PERSONAL EFFECTS, LUGGAGE AND PARCELS WITHIN THE MAGISTERIAL DISTRICTS OF THE CAPE, WYNBERG, BELLVILLE, SIMONSTOWN, GOODWOOD AND KUILSRIVER AND PASSENGERS AND THEIR PERSONAL EFFECTS, LUGGAGE AND PARCELS OVER THE FOLLOWING ROUTES CITY - BLOUBERG - MELKBOSSTRAND - FROM RIEBEECK STREET, ADDERLEY STREET, HEERENGRACHT, HERTZOG BOULEVARD, PIROW STREET, NATIONAL ROAD, MARINE DRIVE, PAARDEN ISLAND ROAD, CARLISLE STREET, NEPTUNE STREET, SERVICE ROAD, SECTION STREET, KOEBERG ROAD TO KILLARNEY, THEN BLOUBERG MAIN ROAD, OTTO DU PLESSIS DRIVE, SIR DAVID BAIRD DRIVE, BLOUBERG, THEN ALONG SIR BAIRD DRIVE, OTTO DU PLESSIS DRIVE, 11TH AVENUE (MELKBOSSTRAND), MOSTERT STREET, TO TERMINUS ΙN 6TH AVENUE: RETURNING VIA 6TH AVENUE, OTTO DU PLESSIS DRIVE, THEN SAME ROUTE AS FAR AS HEERENGRACHT, HANS STRIJDOM AVENUE, LONG STREET TO RIEBEECK STREET. SCOTTSDENE (KRAAIFONTEIN) - HOCROFT FARM - DURBANVILLE FROM SCOTTSDENE (KRAAIFONTEIN) ALONG THE OLD PAARL ROAD LEFT INTO AND ALONG THE FISANTEKRAAL - AGTER PAARL ROAD THEN LEFT INTO AND ALONG THE MALMESBURY - DURBANVILLE ROAD TO A TERMINAL POINT IN DURBANVILLE. RETURN VIA THE SAME ROUTE . BELLVILLE STATION - KRAAIFONTEIN - SCOTTSDENE AND DE NOVO FROM BLANCKENBERG STREET AND/OR CHARL MALAN STREET ALONG RAILWAY STREET, WILSHAMER STREET, CHARL MALAN STREET, DURBAN STREET, VOORTREKKER ROAD, OT.D PAARL ROAD, AS FAR AS DE NOVO - RETURNING VIA OLD PAARL ROAD, VOORTREKKER ROAD, DURBAN STREET, RAILWAY STREET, BLANCKENBERG STREET AND WILSHAMMER STREET TO CHARL MALAN STREET. BELLVILLE STATION - BLACKHEATH - LAYMORE FARM FROM BELLVILLE STATION, VIA SOUTH STREET, BLANCKENBERG STREET, WILSHAMMER

STREET, CHARL MALAN STREET, VOORTREKKER ROAD, STRAND ROAD, STATION ROAD ΤO KUILS RIVER STATION, RETURNING TO STRAND ROAD AND CONTINUING AS FAR AS: A. JUNCTION OF WIMBLEDON ROAD, THEN ALONG WIMBLEDON ROAD TO B.M.C. MOTOR COMPANY WORKS, RETURNING VIA SAME ROUTE TO BELLVILLE STATION. B. LAYMORE FARM, RETURNING VIA SAME ROUTE TO BELLVILLE STATION. EERSTE RIVER - KLEINVLEI ******************* FROM EERSTE RIVER STATION VIA THE STRAND ROAD THEN ALONG KLEINVLEI STREET AND KEEROM STREET TO A POINT AT THE END OF THE EXISTING KEEROM STREET NEAR ITS INTERSECTION WITH PROTEA AVENUE. RETURN VIA THE SAME ROUTE TO EERSTE RIVER STATION. MOWBRAY - CALTEX REFINERY - POTSDAM ***** FROM MOWBRAY VIA DURBAN ROAD, KLIPFONTEIN ROAD, ATHLONE, KLIPFONTEIN ROAD. VANGUARD DRIVE, GUNNERS CIRCLE, VANGUARD DRIVE AND BOUNDARY ROAD AND MALMESBURY NATIONAL ROAD (N7), TO CALTEX (AFRICA) LIMITED REFINERY AND POTSDAM. KILLARNEY - NUCLEAR POWER STATION AT DUINEFONTEIN FROM THE CAMBRIDGE HOTEL, MILNERTON VIA KOEBERG ROAD TO KILLARNEY THEN VIA BLOUBERG MAIN ROAD, OTTO DU PLESSIS DRIVE, SIR DAVID BAIRD DRIVE, BLOUBERG THEN ALONG SIR DAVID BAIRD DRIVE, OTTO DU PLESSIS DRIVE, 11TH AVENUE (MELKBOSSTRAND) MOSTERT STREET AS FAR AS MELKBOSSTRAND TERMINUS IN 6TH AVENUE THEN ALONG THE DUINEFONTEIN ROAD AS FAR AS THE NUCLEAR POWER STATION AT DUINEFONTEIN. RETURN VIA THE SAME ROUTE. HANOVER PARK - FIRGROVE (DIRECT) ****************************** FROM FIRGROVE STATION ROAD, INTO VOORTREKKER ROAD PASS FAURE STATION, LEFT INTO THE STELLENBOSCH NATIONAL ROAD, RIGHT INTO OLD STRAND ROAD, LEFT INTO THE KUILS RIVER NATIONAL ROAD, RIGHT INTO THE SWARTKLIP ROAD, OVER THE RAILWAY CROSSING TO CROSSROADS AT PHILIPPI. ALONG LANSDOWNE ROAD INTO HANOVER PARK AVENUE, SURRAN ROAD, STONELANDS ROAD, LONSTON ROAD, TO A TERMINAL POINT IN LANSPORT ROAD, HANOVER PARK TERMINUS. RETURN VIA THE SAME ROUTE. FIRGROVE - HANOVER PARK (VIA COAST ROAD) ************************************ FROM FIRGROVE STATION VIA OLD STRAND ROAD LEFT INTO AND ALONG STELLENBOSCH ROAD OVER NATIONAL ROAD (N2) BRIDGE INTO THE COASTAL ROAD (BADEN POWELL DRIVE) RIGHT INTO AND ALONG SWARTKLIP ROAD LEFT INTO LANSDOWNE ROAD RIGHT INTO HEIN ROAD LEFT INTO LANSDOWNE ROAD AS FAR AS HANOVER PARK TERMINUS. RETURN VIA THE SAME ROUTE. DASSENBERG - KILLARNEY FROM DASSENBERG - SIDING AND CHATSWORTH ALONG THE LOCAL ROAD TO ITS INTERSECTION WITH CAPE TOWN/MALMESBURY NATIONAL ROAD (N7) ALONG THE NATIONAL ROAD TO ITS INTERSECTION WITHIN THE ROAD LEADING TO POTSDAM. THROUGH POTSDAM TO AN INTERCHANGE POINT AT KILLARNEY. RETURN VIA SAME ROUTE . KILLARNEY - HANOVER PARK

***** FROM KILLARNEY VIA KOEBERG ROAD, PLATTERKLOOF ROAD, MALMESBURY NATIONAL ROAD (N7), VANGUARD DRIVE, HEIN ROAD AND LANSDOWNE ROAD TO HANOVER PARK TERMINUS. RETURN VIA SAME ROUTE. DASSENBERG SIDING - CAPE TOWN VIA NATIONAL ROAD FROM DASSENBERG SIDING VIA CHATSWORTH AND GROENRIVIER ONTO AND ALONG THE NATIONAL ROAD (N7), KOEBERG ROAD, VOORTREKKER ROAD, ALBERT ROAD, RUSSEL STREET, SIR LOWRY ROAD, PIROW STREET OVER PIROW BRIDGE TO TERMINAL POINT ON THE CAPE TOWN GOLDEN ACRE. RETURN VIA THE SAME ROUTE, SUBJECT TO THE CONDITION THAT ON THE FORWARD JOURNEY TO CAPE TOWN NO PASSENGERS BE PICKED UP ALONG THE NATIONAL ROAD (N7) AND ON THE RETURN JOURNEY FROM CAPE TOWN NO PASSENGERS BE SET DOWN ALONG THE NATIONAL ROAD (N7). MALMESBURY ROUTE DESCRIPTION: ****** A) MALMESBURY VIA ABBOTSDALE/KILLARNEY - CAPE TOWN ***** DEPART MALMESBURY TERMINUS IN ZAMIA STREET, LEFT JAKARANDA, LEFT UNKNOWN STREET, LEFT IRIS, RIGHT GARDENIA, RIGHT HANEKOM, LEFT LEEUBEKKIE, LEFT HIVICUS, RIGHT GARDENIA, LEFT FRAISIA, LEFT ACRELAAN, RIGHT JAKARANDA, RIGHT ACACIA, LEFT DISIA, RIGHT ABBOTSDALE ROAD, LEFT N7, RIGHT POTSDAM, KOEBERG ROAD, (VIA KILLARNEY) KOEBERG ROAD, RIGHT VOORTREKKER ROAD, RIGHT AROUND SALT RIVER TRAFFIC CIRCLE INTO ALBERT ROAD, NEWMARKET ROAD, STRAND STREET EXT., LEFT BUITEKANT STREET TO CAPE TOWN, GOLDEN ACRE. B) CAPE TOWN - MALOMESBURY VIA KILLARNEY/ABBOTSDALE DEPART FROM CAPE GOLDEN ACRE, TO BUITEKANT STREET RIGHT STRAND STREET EXT. NEWMARKET ROAD, ALBERT ROAD, INTO SALT RIVER TRAFFIC CIRCLE ARUND LEFT VOORTREKKER ROAD, LEFT KOEBERG ROAD (VIA KILLARNEY) KOEBERG ROAD, POTSDAM, LEFT N7 RIGHT ABBOTDALE ROAD, LEFT DISIA, RIGHT ACACIA, LEFT JAKARANDA, LEFT ACRELAAN RIGHT FRAISIA RIGHT GARDENIA LEFT HIVICUS, RIGHT LEEUBEKKIE RIGHT HANEKOM LEFT GARDENIA, LEFT IRIS, RIGHT UNKNOWN STREET, RIGHT JAKARANDA, RIGHT ZAMIA STREET, TO MALMESBURY TERM. C) CAPE TOWN - WESBANK (MALMESBURY) VIA KILLARNEY/ABBOTSDALE DEPART FROM CAPE TOWN TO BUITEKANT STREET RIGHT, RIGHT STRAND STREET EXT., NEWMARKET ROAD, ALBERT ROAD, INTO SALT RIVER TRAFFIC CIRCLE AROUND LEFT VOORTREKKER ROAD, LEFT KOEBERG (VIA KILLARNEY) KOEBERG ROAD, POTSDAM, LEFT N7 RIGHT ABBOTSDALE ROAD, LEFT DISIA, RIGHT ACACIA, LEFT JAKARANDA, LEFT ACRELAAN, RIGHT FRAISIA, RIGHT GARDENIA, LEFT HIVICUS, RIGHT LEEUBEKKIE, RIGHT HANEKOM, LEFT GARDENIA, LEFT IRIS, RIGHT UNKNOWN STREET, RIGHT JAKARANDA, RIGHT ZAMIA STREET, IN VIA MALMESBURY TERM VIA IRIS ROAD, ALPHA. RIGHT MYRTLE ROAD, RIGHT THEN WESTBANK PARKING AREA. D) WESBANK (MALMESBURY) - CAPE TOWN VIA ABBOTSDALE/KILLARNEY DEPART FROM WESBANK PARKING AREA, THEN LEFT MYRTLE ROAD, RIGHT ALPHA, TRIS ROAD VIA MALMESBURY TERMINUS IN ZAMIA STREET, LEFT JAKARANDA, LEFT UNKNOWN STREET, LEFT IRIS, RIGHT GARDENIA, RIGHT HANEKOM, LEFT LEEUBEKKIE, LEFT

HIVICUS, RIGHT GARDENIA, LEFT FRAISIA, LEFT ACRELAAN, RIGHT JAKARANDA, RIGHT ACACIA, LEFT DISIA, RIGHT ABBOTSDALE ROAD, LEFT N7, RIGHT POTSDAM, KOEBERG ROAD, (VIA KILLLARNEY) KOEBERG ROAD, RIGHT VOORTREKKER ROAD, RIGHT AROUND SALT RIVER TRAFFIC CIRCLE INTO ALBERT ROAD, NEWMARKET ROAD, STRAND STREET EXT., LEFT BUITEKANT STREET TO CAPE TOWN GOLDEN ACRE. E) MALMESBURY - A.D.E. VIA ABBOTSDALE/KALBASKRAAL/ATLANTIS IND DEPART MALMESBURY TERMINUS IN ZAMIA STREET, LEFT JAKARANDA, LEFT UNKNOWN STREET, LEFT IRIS, RIGHT GARDENIA, RIGHT HANEKOM, LEFT LEEUBEKKIE, LEFT HIVICUS, RIGHT GARDENIA, LEFT FRAISIA, LEFT ACRELAAN, RIGHT JAKARANDA, RIGHT ACACIA, LEFT DISIA, RIGHT ABBOTSDALE ROAD, LEFT N7, LEFT INTO KALBASKRAAL ROAD, THEN RETURN VIA KALBASKRAAL ROAD TOWARDS N7, THEN TURN LEFT ONTO N7, RIGHT KLEIN DASSENBERG DRIVE, RIGHT MELKBOS (ATLANTIS IND), LEFT CHRISTOPHER STARKE, THEN ACROSS CHAREL UYS INTO CHRISTOPHER STARKE, LEFT JOHN VAN NIEKERK, THEN OVER CHAREL UYS INTO JOHAN VAN NIEKERK, THEN RIGHT NEIL HARE, RIGHT CHARLES PIERS, RIGHT VIA WILLIAM GOURLAY TO A.D.E. F) A.D.E. MALMESBURY VIA ATLANTIS IND/KALBASKRAAL/ABBOTSDALE DEPART FROM A.D.E. TO GOURLAY WILLIAM VIA LEFT CHARLES PIERS, LEFT NEIL HARE, THEN LEFT JOHN VAN NIEKERK, INTO CHAREL UYS, THEN OVER JOHAN VAN NIEKERK, CHRISTOPHER STARKE, INTO CHAREL UYS, THEN CHRISTOPHER STARKE, RIGHT (ATLANTIS IND) MELKBOS LEFT KLEIN DASSENBERG DRIVE, LEFT N7 ONTO TURN RIGHT N7 RIGHT TOWARDS KALBASKRAAL ROAD, VIA THEN RETURN RIGHT ABBOTSDALE ROAD, LEFT DISIA, RIGHT ACACIA, LEFT JAKARANDA, LEFT ACRELAAN, RIGHT FRAISIA, RIGHT GARDENIA, LEFT HIVICUS, RIGHT LEEUBEKKIE RIGHT HANEKOM, LEFT GARDENIA, LEFT IRIS, RIGHT UNKNOWN STREET, JAKARANDA, RIGHT ZAMIA STREET, TO MALMESBURY TERM. G) MALMESBURY VIA ABBOTSDALE/KALBASKRAAL/KILLARNEY - CAPE TOWN DEPART MALMESBURY TERMINUS IN ZAMIA STREET, LEFT JAKARANDA, LEFT UNKNOWN STREET, LEFT IRIS, RIGHT GARDENIA, RIGHT HANEKOM, GARDENIA, RIGHT HANEKOM, LEFT LEEUBEKKIE, LEFT HIVICUS, RIGHT GARDENIA, LEFT FRAISIA, LEFT ACRELAAN, RIGHT JAKARANDA, RIGHT ACACIA, LEFT DISIA, RIGHT ABBOTSDALE ROAD, LEFT Ν7, RIGHT POTSDAM, KOEBERG ROAD, (VIA KILLARNEY) KOEBERG ROAD, RIGHT VOORTREKKER ROAD, RIGHT AROUND SALT RIVER TRAFFIC CIRCLE INTO ALBERT ROAD. NEWMARKET ROAD, STRAND STREET EXT., LEFT BUITEKANT STREET TO CAPE TOWN GOLDEN ACRE. H) CAPE TOWN - MALMESBURY VIA KILLARNEY / KALBASKRAAL / ABBOTSDALE DEPART FROM CAPE TOWN GOLDEN ACRE TO BUITEKANT STREET, RIGHT STRAND STREET, EXT NEWMARKET ROAD, ALBERT ROAD, INTO SALT RIVER TRAFFIC CIRCLE AROUND LEFT VOORTREKKER ROAD, LEFT KOEBERG ROAD, (VIA KILLARNEY) KOEBERG ROAD, POTSDAM LEFT N7 RIGHT ABBOTSDALE ROAD, LEFT DISIA LEFT JARKANDA, RIGHT ACRELAAN, RIGHT FRAISIA, RIGHT GARDENIA LEFT HIVICUS, RIGHT LEEUBEKKIE, RIGHT HANEKOM, LEFT GARDENIA, LEFT IRIS RIGHT UNKNOWN STREET, RIGHT JAKARANDA, RIGHT ZAMIA STREET, TO MALMESBURY TERM. I) MALMESBURY - PHILIDELHIA

DEPART MALMESBURY TERMINUS VIA MALMESBURY MAIN ROAD, LEFT OLD MAMRE/DARLING ROAD, LEFT PHILAPDELPHIA ROAD TO PHILADELPHIA TERMINUS. J) PHILADELPHIA - MALMESBURY ***** DEPART FROM RIGHT PHILAPDELPHIA ROAD TO PHILADELPHIA TERMINUS, RIGHT OLD MAMRE/DARLING ROAD, MALMESBURY TERMINUS VIA MALMESBURY MAIN ROAD. K) MALMESBURY - DASSENBERG VIA ABBOTSDALE/KALBASKRAAL DEPART MALMESBURY TERMINUS IN ZAMIA STREET, LEFT JAKARANDA, LEFT UNKNOWN STREET, LEFT IRIS, RIGHT GARDENIA, RIGHT HANEKOM, LEFT LEEUBEKKIE, LEFT HIVICUS, RIGHT GARDENIA, LEFT FRAISIA, LEFT ACRELAAN, RIGHT JAKARANDA, RIGHT ACACIA, LEFT DISIA, RIGHT ABBOTSDALE ROAD, RIGHT N7 LEFT DASSENBERG MAIN ROAD TO DASSENBERG TERMINUS L) DASSENBERG - MALMESBURY DEPART FROM DASSENBERG TERM TO DASSEBERG MAIN ROAD, RIGHT DARLING ROAD/OLD MAMRE INTO MALMESBURY ROAD, VIA MALMESBURY. M) MALMESBURY - DASSENBERG ****** DEPART MALMESBURY TERMINUS VIA MALMESBURY ROAD LEFT INTO OLD MAMRE/DARLING ROAD, LEFT DASSENBERG MAIN ROAD TO DASSENBERG TERMINUS. N) CHATSWORTH VIA DASSENBERG - MALMESBURY DEPART CHATSWORTH TERMINUS IN OUEENS ROAD, LEFT HUDSONSEN ROAD, RIGHT 1ST AVENUE, LEFT MALMESBURY ROAD, RIGHT LINKS, RIGHT MOUNTVIEW ROAD, RIGHT 2ND AVENUE, LEFT ABBOT STREET, RIGHT 5TH AVENUE INTO CHATSWORTH MAIN ROAD, LEFT DASSENBERG MAIN ROAD, LEFT N7, VIA MALMESBURY ROAD TO MALMESBURY TERMINUS. O) MALMESBURY - CHATSWORTH VIA DASSENBERG DEPART FROM MALMESBURY TERMINUS TO MALMESBURY ROAD VIA N7 RIGHT DASSENBERG MAIN ROAD, RIGHT CHARTWORTH MAIN ROAD, INTO 5TH AVENUE, LEFT ABBOT STREET. RIGHT 2ND AVENUE LEFT MOUNTVIEW ROAD LEFT LINKS, LEFT MALMESBURY ROAD, RIGHT 1ST AVENUE, LEFT HUDSONSEN ROAD, RIGHT QUEENS ROAD, IN CHATWORTH TERM. P) DARLING - MALMESBURY ******************* DEPART DARLING TERMINUS IN 17TH AVENUE, LEFT DURBAN ROAD, LEFT CALEDON, RIGHT CHURCH STREET, LEFT INTO OLD MAMRE/DARLING STREET, LEFT MALMESBURY ROAD TO TERMINUS. Q) MALMESBURY - DARLING DEPART FROM TERMINUS TO MALMESBURY RIGHT DARLING/OLD MAMRE INTO RIGHT CHURCH STREET LEFT CALEDON, RIGHT DURBAN ROAD, RIGHT 17TH AVENUE DARLING TERMINUS. MALMESBURY - CAPE TOWN ****************** NOT MORE THAN 15 RESIDENTS OF MALMESBURY AND KALBASKRAAL AND RESIDENTS OF MALMESBURY, ABBOTSDALE, KALBASKRAAL AND VAN SCHOORSDRIF - EMPLOYED OR AT

SCHOOL IN CAPE TOWN AND VICINITY - BETWEEN WESBANK, MALMESBURY AND THE

STATION DECK, CAPE TOWN VIA - THE SAME ROUTE.

ABBOTSDALE - CAPE TOWN ***** FROM MALMESBURY ALONG NATIONAL ROAD, AS FAR AS ROAD LEADING TO ABBOTSDALE, THEN THROUGH ABBOTSDALE AND KALBASKRAAL BACK INTO AND ALONG THE NATIONAL ROAD, TYGERVALLEY ROAD, KOEBERG ROAD, THROUGH MILNERTON AND BROOKLYN INTO MAITLAND THEN VIA VOORTREKKER ROAD, ALBERT ROAD, RUSSEL STREET, SIR LOWRY ROAD AND PIROW STREET, TO TERMINAL POINT ON THE CAPE TOWN STATION DECK. RETURNING VIA THE SAME ROUTE AS FAR AS THE TERMINAL POINT IN ABBOTSDALE, THEN BACK ONTO AND ALONG THE OLD CAPE TOWN/MALMESBURY ROAD INTO MALMESBURY. PHILADELPHIA - CAPE TOWN FROM MALMESBURY ALONG THE OLD MALMESBURY/CAPE TOWN ROAD AS FAR AS THE ROAD LEADING INTO ABBOTSDALE - RETURNING TO MALMESBURY VIA THE SAME ROUTE AND THEN VIA NATIONAL ROAD, THROUGH PHILADELPHIA TO VAN SCHOORSDRIFT, THEN VIA STEELWATER AND KALKFONTEIN, BACK ONTO AND ALONG THE NATIONAL ROAD AND KOEBERG ROAD, THROUGH MILNERTON INTO MAITLAND, THEN VIA VOORTREKKER ROAD, ALBERT ROAD, RUSSEL STREET, SIR LOWRY ROAD AND PIROW STREET TO TERMINAL POINT ON THE CAPE TOWN STATION DECK. RETURNING VIA THE SAME ROUTE AS FAR AS THE TERMINAL POINT IN ABBOTSDALE THEN BACK ONTO AND ALONG THE NATIONAL ROAD INTO MALMESBURY. KALBASKRAAL - CAPE TOWN FROM MALMESBURY ALONG OLD MALMESBURY/CAPE TOWN ROAD INTO ABBOTSDALE THEN RETURNING TO AND ALONG SAME ROAD THROUGH KALBASKRAAL ONTO AND ALONG THE NATIONAL ROAD, TIGERVALLEY ROAD AND KOEBERG ROAD, THROUGH MILNERTON INTO MAITLAND THEN VIA VOORTREKKER ROAD, ALBERT ROAD, RUSSEL STREET, SIR LOWRY ROAD, PIROW STREET TO TERMINAL POINT ON THE CAPE TOWN STATION DECK. RETURNING VIA THE SAME ROUTE. MALMESBURY - CAPE TOWN (NATIONAL ROAD) ********************************** FROM MALMESBURY ALONG NATIONAL ROAD AND KOEBERG ROAD, THROUGH MILNERTON INTO MAITLAND THEN VIA VOORTREKKER ROAD, ALBERT ROAD, RUSSEL STREET, SIR LOWRY ROAD, PIROW STREET TO TERMINAL POINT ON THE CAPE TOWN STATION DECK. RETURN VIA THE SAME ROUTE. MAMRE - CAPE TOWN (VIA PELLA) -***** FROM MAMRE VIA MAMRE LOCAL ROAD, DARLING ROAD AND MISSION ROAD TO PELLA, BACK ONTO AND ALONG THE DARLING ROAD AND CAPE TOWN/MALMESBURY NATIONAL ROAD, ALONG NATIONAL ROAD AND KOEBERG ROAD THROUGH POTSDAM, KILLARNEY, MILNERTON AND BROOKLYN ONTO VOORTREKKER ROAD, NEWMARKET STREET, RUSSEL STREET, SIR LOWRY ROAD, PIROW STREET, OVER PIROW BRIDGE TO TERMINAL POINT ON CAPE TOWN STATION DECK. RETURN VIA THE SAME ROUTE. MAMRE - CAPE TOWN VIA PELLA, PAARL/CAPE TOWN AND MALMESBURY/CAPE TOWN NATIONAL ROAD: ** FROM MAMRE VIA LOCAL ROAD, DARLING ROAD AND MISSION ROAD INTO PELLA, THEN VIA DARLING ROAD, MALMESBURY/CAPE TOWN NATIONAL ROAD, PAARL/CAPE TOWN NATIONAL ROAD, KOEBERG ROAD, VOORTREKKER ROAD, ALBERT ROAD, NEWMARKET STREET, RUSSEL STREET, SIR LOWRY ROAD, PIROW STREET OVER PIROW BRIDGE TO CAPE TOWN STATION DECK. RETURN VIA THE SAME ROUTE.

MAMRE - CAPE TOWN (VIA MELKBOSSTRAND)

FROM MAMRE VIA MAMRE LOCAL ROAD AND DARLING ROAD TO ITS INTERSECTION WITH CAPE TOWN/DARLING ROAD, ALONG MELKBOSSTRAND/DARLING ROAD TO MELKBOSSTRAND, THEN ALONG THE COAST ROAD TO BLOUBERGSTRAND, THEN VIA KILLARNEY, MILNERTON AND BROOKLYN ONTO VOORTREKKER ROAD AT MAITLAND, CONTINUING ALONG VOORTREKKER ROAD, ALBERT ROAD, NEWMARKET STREET, RUSSEL STREET, SIR LOWRY ROAD, PIROW STREET OVER PIROW BRIDGE TO TERMINAL POINT ON THE CAPE TOWN STATION DECK. RETURN VIA THE SAME ROUTE. MAMRE - CAPE TOWN (VIA DASSENBERG, CHATSWORTH AND ADDERLEY ROAD) FROM MAMRE VIA SAXONWORLD, CHATSWORTH AND DASSENBERG ONTO NATIONAL ROAD, THEN VIA PHILADELPHIA, ADDERLEY ROAD, DURBANVILLE, BELLVILLE, VOORTREKKER ROAD, ALBERT ROAD, NEWMARKET STREET, RUSSEL STREET, SIR LOWRY ROAD, PIROW STREET OVER PIROW BRIDGE TO TERMINAL POINT ON THE CAPE TOWN STATION DECK. RETURN VIA THE SAME ROUTE. DARLING - MAMRE - CAPE TOWN (VIA PAARDEN EILAND) FROM TERMINAL POINT AT THE ENTRANCE TO THE TOWNSHIP AT DARLING, THROUGH MAMRE ALONG DARLING ROAD TO ITS JUNCTION WITH THE MALMESBURY/CAPE TOWN NATIONAL ROAD, THEN VIA POTSDAM, KILLARNEY, MILNERTON, KOEBERG ROAD, WYATT STREET (PAARDEN EILAND) SECTION STREET, MARINE DRIVE, TABLE BAY BOULEVARD (WOODSTOCK), LOWER CHURCH STREET, NEW MARKET STREET, RUSSEL STREET, SIR LOWRY ROAD, PIROW STREET, PIROW BRIDGE TO TERMINAL POINT ON CAPE TOWN STATION DECK. RETURN VIA THE SAME ROUTE. NYANGA/GUGULETU TO CALTEX REFINERY/POTSDAM ***** FROM NYANGA TERMINUS VIA GUGULETU AND ROADS NY6 AND NY1 TO KLIPFONTEIN ROAD THEN VIA: (A) VANGUARD DRIVE (AND LANGA) AND GUNNERS CIRCLE; AND/OR (B) NYANGA WEST ROAD, BOUNDARY ROAD, VANGUARD DRIVE, MALMESBURY NATIONAL ROAD TO CALTEX (AFRICA) LIMITED REFINERY AND POTSDAM AND RETURN VIA THE SAME ROUTE. MFULENI TO KUILS RIVER STATION VIA BLACKHEATH STATION: ROUTE A:- FROM MFULENI TOWNSHIP VIA UNNAMED ACCESS ROAD. FROM TOWNSHIP, UNNAMED ROAD, UNNAMED ROAD, UNNAMED ROAD, UNNAMED ROAD, UNNAMED ROAD, UNNAMED ROAD, MAIN ROAD, CAMPAGNE STREET, FABRIEK STREET, UNNAMED ROAD, SAMMY ROAD, STATION ROAD. RETURN VIA THE SAME ROUTE. ROUTE B - MFULENI TO KUILS RIVER STATION VIA NOOIENSFONTEIN ROAD - FROM MFULENI TOWNSHIPS VIA UNNAMED ROAD. FROM TOWNSHIPS, UNNAMED ROAD, NOOIENSFONTEIN ROAD, RAILWAY BRIDGE, DE KUILERN STREET, MURRAY STREET, UNNAMED ROAD, SAMMY ROAD, STATION ROAD. RETURN VIA THE SAME ROUTE. ROUTE C: - MFULENI - NYANGA AND GUGULETU - FROM MFULENI VIA UNNAMED ROAD, THEN ALONG OLD STRAND - CAPE TOWN ROAD TO ITS JUNCTION WITH NATIONAL ROAD N2 AT SWARTKLIP JUNCTION. THEN VIA NATIONAL ROAD N2 AS FAR AS BORCHARDS QUARRY ROAD. THEN ALONG BORCHARDS QUARRY ROAD, NY108, OWEN DRIVE, MILLERS STREET, ZWELITSHA DRIVE, SITHANDATU AVENUE, TERMINUS STREET, NY78, NY1, NY109 TO TERMINUS AT HEIDEVELD STATION. RETURN JOURNEY VIA THE SAME ROUTE. ROUTE D - MFULENI - FAURE - FROM MFULENI VIA UNNAMED ROAD THEN ALONG OLD CAPE TOWN - STRAND ROAD AS FAR AS FAURE. RETURN VIA THE SAME ROUTE. KHAYELITSHA - SOMERSET WEST FROM KHAYELITSHA BUS TERMINUS VIA KHAYELITSHA, LINK ROAD TO SITE C (SITE

SERVICE CAMP), THROUGH SITE C TO SWARTKLIP ROAD, RIGHT ONTO KUILS RIVER FREEWAY, ONTO N2 TOWARDS SOMERSET WEST, LEFT R44, RIGHT MAIN ROAD, RIGHT CHURCH STREET TO SOMERSET WEST BUS TERMINUS. RETURN OVER THE REVERSE OF THE ABOUT ROUTE. ATLANTIS ******* A) ATLANTIS - SAXONSEA (INTERNAL) FROM C/O STARKE AND C. UYS VIA C UYS, KERRIA STREET, GARDENIA STREET, OVER CHAREL UYS STREET INTO GARDENIA STREET, GROSVENORE, PALMER, MEERMIN, REYGERSDAL, CHAREL UYS, SAMPSON RIGHT AROUND WESFLEUR, ANNA LANE VIA GROSVENOR TO SAXONSEA TERMINUS AND RETURN. B) ATLANTIS - CNR HEIN AND KLIPFONTEIN ROAD, CAPE TOWN METROPOLITAN AREA ** DEPART SAXONSEA TERMINUS, GROSVENOR, ANNA LANE, BRUTUS, CHAREL UYS, REYGERSDAL, MEERMIN, PALMER AVENUE, GROSVENOR INTO GARDENIA, KERRIA, CHAREL UYS, DASSENBERG DRIVE, WESTCOAST ROAD, BLAAUWBERG (VIA TABLE VIEW SHOPPING CENTRE), KOEBERG ROAD, (VIA KILLARNEY TERMINUS), MONTAGUE DRIVE, BOSMANDAM ROAD, N7, VANGUARD DRIVE, KLIPFONTEIN ROAD, HEINS ROAD, LANSDOWNE ROAD, OTTERY ROAD, LONEDOWN ROAD, STONELANDS ROADS, SURREN ROAD, HANOVER PARK TERMINUS AND RETURN. C) ATLANTIS (WESFLEUR) - MAMRE AND RETURN ***** FROM A.D.E. VIA WILLIAM GOURLAY, CHARLES PIERS, NIEL HARE ROAD, JOHN VAN NIEKERK STREET, CHAREL UYS DRIVE, CHRISTOPHER STARKE, CHAREL UYS DRIVE, OLD MAMRE/DARLING ROAD, MAMRE MAIN ROAD, AROUND TRAFFIC CIRCLE, ENON ROAD, PARADISE ROAD, SILVERSTREAM ROAD, TO CNR. OLD MAMRE/DARLING ROAD AND RETURN. D) ATLANTIS (WESFLEUR) - MALMESBURY AND RETURN ***** FROM A.D.E. VIA WILLIAM GOURLAY, CHARLES PIERS, NIEL HARE ROAD, JOHN VAN NIEKERK STREET, CHAREL UYS, JOHAN VAN NIEKERK STREET, CHRISTOPHER STARKE, CHAREL UYS, MELKBOS STREET (ATLANTIS INDUSTRIA), KLEIN DASSENBERG DRIVE, Ν7 TOWARDS KALBASKRAAL ROAD, ONTO KALBASKRAAL ROAD, N7, ABBOTSDALE ROAD, DISIA STREET, ACACIA STREET, JAKARANDA STREET, ACRELAAN, FRAISIA STREET, GARDENIA STREET, HIVICUS STREET, LEEUBEKKIE STREET, HANEKOM STREET, GARDENIA STREET, IRIS STREET, JAKARANDA STREET, ZAMIA STRAAT, MALMESBURY TERMINUS AND RETURN. TO AND FROM MITCHELLS PLAIN ********************** A) MITCHELLS PLAIN - NYANGA STATION ***** FROM THE TERMINUS IN MITCHELLS PLAIN (TOWN CENTRE), EISLEBEN ROAD OR WELTEVREDEN ROAD, LANSDOWNE ROAD, DUINEFONTEIN ROAD, NYANGA STATION AND RETURN. B) MITCHELLS PLAIN - MANNENBERG TERMINUS

MITCHELLS PLAIN TERMINUS (TOWN CENTRE), EISLEBEN ROAD OR WELTEVREDEN ROAD, LANSDOWNE ROAD, VYGEKRAAL STREET, MANENBERG TERMINUS AND RETURN. C) MITCHELLS PLAIN - BLUE WATERS HOLIDAY RESORT FROM TERMINUS IN MITCHELLS PLAIN (TOWN CENTRE), VIA SWARTKLIP ROAD TO THE MUNICIPAL OFFICE IN BLUE WATERS HOLIDAY RESORT AND RETURN. D) MITCHELLS PLAIN - SWARTKLIP INDUSTRIA FROM TERMINUS IN MITCHELLS PLAIN (TOWN CENTRE) VIA MORGENSTER TO THE TERMINUS AT SWARTKLIP INDUSTRIA AREA AND RETURN. E) MITCHELLS PLAIN - CROSSROADS ******************************* FROM TERMINUS IN MITCHELLS PLAIN (TOWN CENTRE) VIA EISLEBEN ROAD TO TERMINUS IN CROSSROADS AND RETURN. F) MITCHELLS PLAIN TERMINUS - MITCHELLS PLAIN RAILWAY STATION BETWEEN TERMINUS IN MITCHELLS PLAIN (TOWN CENTRE) AND THE RAILWAY STATION IN MITCHELLS PLAIN AND RETURN. G) MITCHELLS PLAIN INTERNAL ROUTE ********************************** LENTEGEUR STATION BUS TERMINUS, LAVENDER ROAD, MERRYDALE ROAD, SNAPDRAGON ROAD, EISLEBEN ROAD, EROS WAY, MITCHELL AVENUE, MORGENSTER ROAD, WESTGATE MALL, MORGENSTER ROAD, DAGBREEK STREET, PARK ROAD, THE CEDARS, WELTEVREDEN, SPINE ROAD, CARAVELLE ROAD, MERRYDALE ROAD, SPINE ROAD, KATDORING STREET 6TH AVENUE 7TH AVENUE, TOWN CENTRE TERMINUS AND RETURN. H) STRANDFONTEIN - BUCK ROAD TERMINUS *********** FROM STRANDFONTEIN (SUBURB OF MITCHELLS PLAIN) VIA STRANDFONTEIN ROAD, FIFTH AVENUE TO BUCK ROAD TERMINUS AND RETURN. I) STRANDFONTEIN - HANOVER PARK TERMINUS FROM STRANDFONTEIN (SUBURB OF MITCHELLS PLAIN) VIA STRANDFONTEIN ROAD, WETTON CIRCLE, LANSDOWNE ROAD TO HANOVER PARK TERMINUS AND RETURN TO STRANDFONTEIN. J) STRANDFONTEIN - MUIZENBERG FROM STRANDFONTEIN (SUBURB OF MITCHELLS PLAIN) VIA BADEN POWELL DRIVE, ROYAL ROAD, BEACH ROAD TO ATLANTIC ROAD TERMINUS, MUIZENBERG AND RETURN VIA THE SAME ROUTE. K) MITCHELLS PLAIN - ATHLONE INDUSTRIA FROM MITCHELLS PLAIN (TOWN CENTRE) VIA WELTEVREDEN ROAD, LANSDOWNE ROAD, VANGUARD DRIVE, NEW TURFHALL ROAD, DAVID STREET, NOLL STREET, ANGELA STREET AND CLAUDE STREET TO ATHLONE INDUSTRIA AND RETURN VIA THE SAME ROUTE. THE FOLLOWING CONDITIONS ARE IMPOSED ON THIS OPERATING LICENCE IN RESPECT OF SCHEDULED BUS SERVICES. ***** THE OPERATING LICENCE IS ISSUED FOR A PERIOD OF FIVE YEARS OR UNTIL THE CURRENT INTERIM CONTRACT IS REPLACED BY A NEGOTIATED CONTRACT (ENTERED INTO BETWEEN THE CITY OF CAPE TOWN AND THE GOLDEN ARROW BUS SERVICES) AS CONTEMPLATED IN SECTION 41 OF THE NATIONAL LAND TRANSPORT ACT (ACT 5 OF 2009), WHICHEVER OCCURS FIRST. WHERE THE INTERIM CONTRACT BETWEEN THE PROVINCIAL GOVERNMENT AND THE OPERATING LICENCE HOLDER (INCLUDING ALL ADDENDUMS TO THIS CONTRACT) IS

TERMINATED, THE OPERATING LICENCE WILL BE CANCELLED SUMMARILY. WHERE THE INTERIM CONTRACT IS AMENDED SO AS TO CHANGE THE AUTHORITY CONVEYED BY THE OPERATING LICENCE, OR TO EXTEND THE DURATION OF THE CONTRACT, THE PROVINCIAL REGULATORY ENTITY MUST AMEND THE OPERATING LICENCE ACCORDINGLY. THE SERVICE TO WHICH THE OPERATING LICENCE RELATES MUST BE PROVIDED IN ACCORDANCE WITH THE VEHICLE OPERATOR AGREEMENT ENTERED INTO BETWEEN THE PROVINCIAL GOVERNMENT AND THE OPERATING LICENCE HOLDER. CHARTER SERVICE ********* 1.FROM POINTS WITHIN A RADIUS OF 20 KM FROM THE OPERATOR'S PLACE OF BUSINESS AT CHRISTOPHER STARK ROAD, ATLANTIS TO PLACES SITUATED WITHIN AN AREA WITH A RADIUS OF 240 KILOMETRES AND RETURN. 2.FROM POINTS WITHIN A RADIUS OF 67 KM FROM THE OPERATOR'S PLACE OF BUSINESS AT 103 BOFORS CIRCLE, EPPING INDUSTRIA TO PLACES SITUATED WITHIN AN AREA WITH A RADIUS OF 240 KILOMETRES AND RETURN. 3. FROM POINTS WITHIN THE MAGISTERIAL DISTRICTS OF BELLVILLE, CAPE TOWN, SIMONSTOWN, WYNBERG, GOODWOOD, KUILS RIVER AND BRACKENFELL TO PLACES SITUATED WITHIN AN AREA WITH A RADIUS OF 240 KILOMETRES AND RETURN 4.FROM POINTS WITHIN A RADIUS OF 20KM FROM MAMRE TO PLACES SITUATED WITHIN AN AREA WITH A RADIUS OF 240 KILOMETRES AND RETURN. CONVEYANCE BY TENDER OR CONTRACT: CONVEYANCE UNDERTAKEN AS AND WHEN REQUIRED - THE CONVEYANCE BY CONTRACT OR AGREEMENT WITH ANY INDUSTRIAL OR COMMERCIAL CONCERN ON THE FOLLOWING ROUTES: (A) WITHIN THE MAGISTERIAL DISTRICT OF THE CAPE, BELLVILLE, WYNBERG, GOODWOOD, KUILS RIVER AND SIMONSTOWN OF THE EMPLOYEES IN THE EMPLOY OF SUCH CONCERN BETWEEN RESIDENTIAL AREA AND PLACE OF EMPLOYMENT WITHIN THE MAGISTERIAL DISTRICTS OF THE CAPE, BELLVILLE, WYNBERG, GOODWOOD, KUILS RIVER AND SIMONSTOWN ALONG ANY EXISTING BUS ROUTE OPERATED BY THE HOLDER OR ALONG ANY COMBINATION OF SUCH ROUTES WITH A DEVIATION FROM OR TO POINTS SITUATED ON EXISTING BUS ROUTES TO OR FROM POINTS SITUATED WITHIN A RADIUS OF 3 KM FROM SUCH ROUTES AND RETURN. TIMETABLE: AS AND WHEN REQUIRED. SCALE OF CHARGES: AS CONTRACTED (B) PERSONS ATTENDING SOCIAL FUNCTIONS OR OTHER PLACES OF AMUSEMENT OR SIGHTSEEING TOURS TO PLACES OF INTEREST OR ATTENDING PICNICS AND SPORTS. FROM ANY PLACE SITUATED NOT MORE THAN 2KM FROM ANY OTHER PLACE SITUATED NOT MORE THAN 2 KM FROM AN EXISTING AUTHORISED ROUTE OF THE HOLDER. (C) PERSONS ATTENDING HOSPITALS OR CLINICS FOR THE PURPOSE OF RECEIVING MEDICAL TREATMENT OR UNDERGOING MEDICAL EXAMINATIONS FROM ANY PLACE SITUATED NOT MORE THAN 2 KM FROM ANY EXISTING AUTHORISED ROUTE OR THE HOLDER TO HOSPITALS OR CLINICS SITUATED NOT MORE THAN 2KM FROM AN EXISTING AUTHORISED ROUTE OF THE HOLDER AND RETURN. GENERIC CONDITIONS IMPOSED ON THIS OPERATING LICENCE IN TERMS OF SECTION 57(5) OF THE NLTA 5/2009: A).THAT THE SERVICE AUTHORIZED BY THE OPERATING LICENCE IS PROVIDED WITH Α

VEHICLE THAT IS AT ALL TIMES COMPLIANT WITH THE CONDITIONS OF THE NATIONAL ROAD TRAFFIC ACT (93 OF 1996) AND THE NATIONAL LAND TRANSPORT ACT (ACT 5 OF 2009). B).THAT THE SERVICE AUTHORIZED BY THE OPERATING LICENCES IS AT ALL TIMES PROVIDED IN A MANNER THAT IS SAFE FOR PASSENGERS AND THAT PASSENGERS ARE AT ALL TIMES TREATED WITH RESPECT AND DIGNITY. C).THAT THE OPERATING LICENCE ONLY BE USED IN RESPECT OF THE VEHICLE SPECIFIED THEREIN. D).THE OPERATOR MUST ENSURE THAT THE DRIVER OF THE VEHICLE SPECIFIED IN THE OPERATING LICENCE IS PROPERLY LICENCED AND HOLD THE REQUIRED PROFESSIONAL DRIVING PERMIT (PRDP). E). THAT THE OPERATOR AND HIS OR HER AUTHORISED EMPLOYEES ALWAYS MAINTAIN GOOD RELATIONS WITH THE GOVERNMENT DEPARTMENTS. F). THE OPERATOR OR HIS OR HER AUTHORISED EMPLOYEES MAY NOT THREATEN OR INTIMIDATE ANY PERSON OR FELLOW OPERATORS. G).WHERE THE OPERATOR OR HIS OR HER AUTHORISED EMPLOYEES IS INVOLVED IN VIOLENT CONFRONTATIONS, THE OPERATING LICENCE WILL BE SUMMARILY CANCELLED USING THE PROVISIONS OF SECTION 79 OF THE NLTA. H).THE OPERATOR AND HIS OR HER AUTHORISED EMPLOYEES MAY NOT DISRUPT ANY GOVERNMENT MEETINGS. I). THE VEHICLE SPECIFIED IN THIS OPERATING LICENCE IS REGISTERED IN THE NAME OF THE OPERATING LICENCE HOLDER J).A DUPLICATE ORIGINAL OPERATING LICENCE MARKED "FOR THE FILE" HAS BEEN ISSUED FOR THE SAME VEHICLE. THE SERIAL NUMBER OF THIS FACE VALUE DOCUMENT IS 3440602. THIS DUPLICATE DOCUMENT MUST BE KEPT IN A SAFE PLACE BY THE OPERATOR (NOT IN THE VEHICLE) AND CANNOT BE USED TO PROVIDE ANY FORM OF PUBLIC TRANSPORT SERVICE. K.WHERE THE ORIGINAL OPERATING LICENCE "MARKED FOR THE VEHICLE" IS LOST OR DAMAGED, THE HOLDER MUST IMMEDIATELY APPLY FOR A DUPLICATE OPERATING LICENCE. THE DUPLICATE ORIGINAL OPERATING LICENCE MARKED "FOR THE FILE" MAY HOWEVER BE USED BY THE OPERATOR DURING COURT CASES TO SHOW THAT THE VEHICLE IS LINKED TO A VALID OPERATING LICENCE. L).WHERE THE DUPLICATE ORIGINAL OPERATING LICENCE MARKED "FOR THE FILE" TS USED TO PROVIDE A PUBLIC TRANSPORT SERVICE WITH A VEHICLE NOT SPECIFIED THEREIN (DIFFERENT REGISTRATION, CHASSIS OR ENGINE NUMBER), THE OPERATING LICENCE WILL BE SUMMARILY WITHDRAWN USING THE PROVISIONS OF SECTION 79 OF THE NATIONAL LAND TRANSPORT ACT (ACT NO.5 OF 2009). IN SUCH CASES, THE OPERATOR WILL HAVE TO SURRENDER BOTH ORIGINAL OPERATING LICENCES AS WELL AS DISTINGUISHING MARKS RELATING TO THE SERVICE. OP.8246961. (2) G.A.B.S. (PTY) LTD ID NO 920123407. (3) DISTRICT: GANYESA. POSTAL ADDRESS: P.O. BOX 1795, CAPE TOWN, 8000. (4) NEW APPLICATION. (5) 1 X 91 PASSENGERS. (6) THE CONVEYANCE OF OTHER. (7) AUTHORITY: BUS ROUTES: ****** PASSENGERS AND THEIR PERSONAL EFFECTS, LUGGAGE AND PARCELS WITHIN THE MAGISTERIAL DISTRICTS OF THE CAPE, WYNBERG, BELLVILLE, SIMONSTOWN, GOODWOOD

AND KUILSRIVER AND PASSENGERS AND THEIR PERSONAL EFFECTS, LUGGAGE AND

PARCELS OVER THE FOLLOWING ROUTES CITY - BLOUBERG - MELKBOSSTRAND - FROM RIEBEECK STREET, ADDERLEY STREET, HEERENGRACHT, HERTZOG BOULEVARD, PIROW STREET, NATIONAL ROAD, MARINE DRIVE, PAARDEN ISLAND ROAD, CARLISLE STREET, NEPTUNE STREET, SERVICE ROAD, SECTION STREET, KOEBERG ROAD TO KILLARNEY, THEN BLOUBERG MAIN ROAD, OTTO DU PLESSIS DRIVE, SIR DAVID BAIRD DRIVE, BLOUBERG, THEN ALONG SIR BAIRD DRIVE, OTTO DU PLESSIS DRIVE, 11TH AVENUE (MELKBOSSTRAND), MOSTERT STREET, TO TERMINUS ΤN 6TH AVENUE: RETURNING VIA 6TH AVENUE, OTTO DU PLESSIS DRIVE, THEN SAME ROUTE AS FAR AS HEERENGRACHT, HANS STRIJDOM AVENUE, LONG STREET TO RIEBEECK STREET. SCOTTSDENE (KRAAIFONTEIN) - HOCROFT FARM - DURBANVILLE FROM SCOTTSDENE (KRAAIFONTEIN) ALONG THE OLD PAARL ROAD LEFT INTO AND ALONG THE FISANTEKRAAL - AGTER PAARL ROAD THEN LEFT INTO AND ALONG THE MALMESBURY - DURBANVILLE ROAD TO A TERMINAL POINT IN DURBANVILLE. RETURN VIA THE SAME ROUTE. BELLVILLE STATION - KRAAIFONTEIN - SCOTTSDENE AND DE NOVO FROM BLANCKENBERG STREET AND/OR CHARL MALAN STREET ALONG RAILWAY STREET, WILSHAMER STREET, CHARL MALAN STREET, DURBAN STREET, VOORTREKKER ROAD, OLD PAARL ROAD, AS FAR AS DE NOVO - RETURNING VIA OLD PAARL ROAD, VOORTREKKER ROAD, DURBAN STREET, RAILWAY STREET, BLANCKENBERG STREET AND WILSHAMMER STREET TO CHARL MALAN STREET. BELLVILLE STATION - BLACKHEATH - LAYMORE FARM FROM BELLVILLE STATION, VIA SOUTH STREET, BLANCKENBERG STREET, WILSHAMMER STREET, CHARL MALAN STREET, VOORTREKKER ROAD, STRAND ROAD, STATION ROAD TO KUILS RIVER STATION, RETURNING TO STRAND ROAD AND CONTINUING AS FAR AS: A. JUNCTION OF WIMBLEDON ROAD, THEN ALONG WIMBLEDON ROAD TO B.M.C. MOTOR COMPANY WORKS, RETURNING VIA SAME ROUTE TO BELLVILLE STATION. B. LAYMORE FARM, RETURNING VIA SAME ROUTE TO BELLVILLE STATION. EERSTE RIVER - KLEINVLEI FROM EERSTE RIVER STATION VIA THE STRAND ROAD THEN ALONG KLEINVLEI STREET AND KEEROM STREET TO A POINT AT THE END OF THE EXISTING KEEROM STREET NEAR ITS INTERSECTION WITH PROTEA AVENUE. RETURN VIA THE SAME ROUTE TO EERSTE RIVER STATION. MOWBRAY - CALTEX REFINERY - POTSDAM ***** FROM MOWBRAY VIA DURBAN ROAD, KLIPFONTEIN ROAD, ATHLONE, KLIPFONTEIN ROAD, VANGUARD DRIVE, GUNNERS CIRCLE, VANGUARD DRIVE AND BOUNDARY ROAD AND MALMESBURY NATIONAL ROAD (N7), TO CALTEX (AFRICA) LIMITED REFINERY AND POTSDAM. KILLARNEY - NUCLEAR POWER STATION AT DUINEFONTEIN

FROM THE CAMBRIDGE HOTEL, MILNERTON VIA KOEBERG ROAD TO KILLARNEY THEN VIA BLOUBERG MAIN ROAD, OTTO DU PLESSIS DRIVE, SIR DAVID BAIRD DRIVE, BLOUBERG THEN ALONG SIR DAVID BAIRD DRIVE, OTTO DU PLESSIS DRIVE, 11TH AVENUE (MELKBOSSTRAND) MOSTERT STREET AS FAR AS MELKBOSSTRAND TERMINUS IN 6TH AVENUE THEN ALONG THE DUINEFONTEIN ROAD AS FAR AS THE NUCLEAR POWER STATION AT DUINEFONTEIN. RETURN VIA THE SAME ROUTE. HANOVER PARK - FIRGROVE (DIRECT) ***** FROM FIRGROVE STATION ROAD, INTO VOORTREKKER ROAD PASS FAURE STATION, LEFT INTO THE STELLENBOSCH NATIONAL ROAD, RIGHT INTO OLD STRAND ROAD, LEFT INTO THE KUILS RIVER NATIONAL ROAD, RIGHT INTO THE SWARTKLIP ROAD, OVER THE RAILWAY CROSSING TO CROSSROADS AT PHILIPPI. ALONG LANSDOWNE ROAD INTO HANOVER PARK AVENUE, SURRAN ROAD, STONELANDS ROAD, LONSTON ROAD, TO A TERMINAL POINT IN LANSPORT ROAD, HANOVER PARK TERMINUS. RETURN VIA THE SAME ROUTE. FIRGROVE - HANOVER PARK (VIA COAST ROAD) ***** FROM FIRGROVE STATION VIA OLD STRAND ROAD LEFT INTO AND ALONG STELLENBOSCH ROAD OVER NATIONAL ROAD (N2) BRIDGE INTO THE COASTAL ROAD (BADEN POWELL DRIVE) RIGHT INTO AND ALONG SWARTKLIP ROAD LEFT INTO LANSDOWNE ROAD RIGHT INTO HEIN ROAD LEFT INTO LANSDOWNE ROAD AS FAR AS HANOVER PARK TERMINUS. RETURN VIA THE SAME ROUTE. DASSENBERG - KILLARNEY FROM DASSENBERG - SIDING AND CHATSWORTH ALONG THE LOCAL ROAD TO ITS INTERSECTION WITH CAPE TOWN/MALMESBURY NATIONAL ROAD (N7) ALONG THE NATIONAL ROAD TO ITS INTERSECTION WITHIN THE ROAD LEADING TO POTSDAM. THROUGH POTSDAM TO AN INTERCHANGE POINT AT KILLARNEY. RETURN VIA SAME ROUTE. KILLARNEY - HANOVER PARK ***** FROM KILLARNEY VIA KOEBERG ROAD, PLATTERKLOOF ROAD, MALMESBURY NATIONAL ROAD (N7), VANGUARD DRIVE, HEIN ROAD AND LANSDOWNE ROAD TO HANOVER PARK TERMINUS. RETURN VIA SAME ROUTE. DASSENBERG SIDING - CAPE TOWN VIA NATIONAL ROAD FROM DASSENBERG SIDING VIA CHATSWORTH AND GROENRIVIER ONTO AND ALONG THE NATIONAL ROAD (N7), KOEBERG ROAD, VOORTREKKER ROAD, ALBERT ROAD, RUSSEL STREET, SIR LOWRY ROAD, PIROW STREET OVER PIROW BRIDGE TO TERMINAL POINT ON THE CAPE TOWN GOLDEN ACRE. RETURN VIA THE SAME ROUTE, SUBJECT TO THE CONDITION THAT ON THE FORWARD JOURNEY TO CAPE TOWN NO PASSENGERS BE PICKED UP ALONG THE NATIONAL ROAD (N7) AND ON THE RETURN JOURNEY FROM CAPE TOWN NO PASSENGERS BE SET DOWN ALONG THE NATIONAL ROAD (N7). MALMESBURY ROUTE DESCRIPTION: A) MALMESBURY VIA ABBOTSDALE/KILLARNEY - CAPE TOWN ****** DEPART MALMESBURY TERMINUS IN ZAMIA STREET, LEFT JAKARANDA, LEFT UNKNOWN

STREET, LEFT IRIS, RIGHT GARDENIA, RIGHT HANEKOM, LEFT LEEUBEKKIE, LEFT HIVICUS, RIGHT GARDENIA, LEFT FRAISIA, LEFT ACRELAAN, RIGHT JAKARANDA, RIGHT ACACIA, LEFT DISIA, RIGHT ABBOTSDALE ROAD, LEFT N7, RIGHT POTSDAM, KOEBERG ROAD, (VIA KILLARNEY) KOEBERG ROAD, RIGHT VOORTREKKER ROAD, RIGHT AROUND SALT RIVER TRAFFIC CIRCLE INTO ALBERT ROAD, NEWMARKET ROAD, STRAND STREET EXT., LEFT BUITEKANT STREET TO CAPE TOWN, GOLDEN ACRE. B) CAPE TOWN - MALOMESBURY VIA KILLARNEY/ABBOTSDALE DEPART FROM CAPE GOLDEN ACRE, TO BUITEKANT STREET RIGHT STRAND STREET EXT. NEWMARKET ROAD, ALBERT ROAD, INTO SALT RIVER TRAFFIC CIRCLE ARUND LEFT VOORTREKKER ROAD, LEFT KOEBERG ROAD (VIA KILLARNEY) KOEBERG ROAD, POTSDAM, LEFT N7 RIGHT ABBOTDALE ROAD, LEFT DISIA, RIGHT ACACIA, LEFT JAKARANDA, LEFT ACRELAAN RIGHT FRAISIA RIGHT GARDENIA LEFT HIVICUS, RIGHT LEEUBEKKIE RIGHT HANEKOM LEFT GARDENIA, LEFT IRIS, RIGHT UNKNOWN STREET, RIGHT JAKARANDA, RIGHT ZAMIA STREET, TO MALMESBURY TERM. C) CAPE TOWN - WESBANK (MALMESBURY) VIA KILLARNEY/ABBOTSDALE DEPART FROM CAPE TOWN TO BUITEKANT STREET RIGHT, RIGHT STRAND STREET EXT., NEWMARKET ROAD, ALBERT ROAD, INTO SALT RIVER TRAFFIC CIRCLE AROUND LEFT VOORTREKKER ROAD, LEFT KOEBERG (VIA KILLARNEY) KOEBERG ROAD, POTSDAM, LEFT N7 RIGHT ABBOTSDALE ROAD, LEFT DISIA, RIGHT ACACIA, LEFT JAKARANDA, LEFT ACRELAAN, RIGHT FRAISIA, RIGHT GARDENIA, LEFT HIVICUS, RIGHT LEEUBEKKIE, RIGHT HANEKOM, LEFT GARDENIA, LEFT IRIS, RIGHT UNKNOWN STREET, RIGHT JAKARANDA, RIGHT ZAMIA STREET, IN VIA MALMESBURY TERM VIA IRIS ROAD, ALPHA, RIGHT MYRTLE ROAD, RIGHT THEN WESTBANK PARKING AREA. D) WESBANK (MALMESBURY) - CAPE TOWN VIA ABBOTSDALE/KILLARNEY DEPART FROM WESBANK PARKING AREA, THEN LEFT MYRTLE ROAD, RIGHT ALPHA, TRTS ROAD VIA MALMESBURY TERMINUS IN ZAMIA STREET, LEFT JAKARANDA, LEFT UNKNOWN STREET, LEFT IRIS, RIGHT GARDENIA, RIGHT HANEKOM, LEFT LEEUBEKKIE, LEFT HIVICUS, RIGHT GARDENIA, LEFT FRAISIA, LEFT ACRELAAN, RIGHT JAKARANDA, RIGHT ACACIA, LEFT DISIA, RIGHT ABBOTSDALE ROAD, LEFT N7, RIGHT POTSDAM, KOEBERG ROAD, (VIA KILLLARNEY) KOEBERG ROAD, RIGHT VOORTREKKER ROAD, RIGHT AROUND SALT RIVER TRAFFIC CIRCLE INTO ALBERT ROAD, NEWMARKET ROAD, STRAND STREET EXT., LEFT BUITEKANT STREET TO CAPE TOWN GOLDEN ACRE. E) MALMESBURY - A.D.E. VIA ABBOTSDALE/KALBASKRAAL/ATLANTIS IND DEPART MALMESBURY TERMINUS IN ZAMIA STREET, LEFT JAKARANDA, LEFT UNKNOWN STREET, LEFT IRIS, RIGHT GARDENIA, RIGHT HANEKOM, LEFT LEEUBEKKIE, LEFT HIVICUS, RIGHT GARDENIA, LEFT FRAISIA, LEFT ACRELAAN, RIGHT JAKARANDA, RIGHT ACACIA, LEFT DISIA, RIGHT ABBOTSDALE ROAD, LEFT N7, LEFT INTO KALBASKRAAL ROAD, THEN RETURN VIA KALBASKRAAL ROAD TOWARDS N7, THEN TURN LEFT ONTO N7, RIGHT KLEIN DASSENBERG DRIVE, RIGHT MELKBOS (ATLANTIS IND), LEFT CHRISTOPHER STARKE, THEN ACROSS CHAREL UYS INTO CHRISTOPHER STARKE, LEFT JOHN VAN NIEKERK, THEN OVER CHAREL UYS INTO JOHAN VAN NIEKERK, THEN RIGHT NEIL HARE, RIGHT CHARLES PIERS, RIGHT VIA WILLIAM GOURLAY TO A.D.E. F) A.D.E. MALMESBURY VIA ATLANTIS IND/KALBASKRAAL/ABBOTSDALE DEPART FROM A.D.E. TO GOURLAY WILLIAM VIA LEFT CHARLES PIERS, LEFT NEIL HARE, THEN LEFT JOHN VAN NIEKERK, INTO CHAREL UYS, THEN OVER JOHAN VAN

NIEKERK, CHRISTOPHER STARKE, INTO CHAREL UYS, THEN CHRISTOPHER STARKE, RIGHT (ATLANTIS IND) MELKBOS LEFT KLEIN DASSENBERG DRIVE, LEFT N7 ONTO TURN RIGHT N7 RIGHT TOWARDS KALBASKRAAL ROAD, VIA THEN RETURN RIGHT ABBOTSDALE ROAD, LEFT DISIA, RIGHT ACACIA, LEFT JAKARANDA, LEFT ACRELAAN, RIGHT FRAISIA, RIGHT GARDENIA, LEFT HIVICUS, RIGHT LEEUBEKKIE RIGHT HANEKOM, LEFT GARDENIA, LEFT IRIS, RIGHT UNKNOWN STREET, JAKARANDA, RIGHT ZAMIA STREET, TO MALMESBURY TERM. G) MALMESBURY VIA ABBOTSDALE/KALBASKRAAL/KILLARNEY - CAPE TOWN DEPART MALMESBURY TERMINUS IN ZAMIA STREET, LEFT JAKARANDA, LEFT UNKNOWN STREET, LEFT IRIS, RIGHT GARDENIA, RIGHT HANEKOM, GARDENIA, RIGHT HANEKOM, LEFT LEEUBEKKIE, LEFT HIVICUS, RIGHT GARDENIA, LEFT FRAISIA, LEFT ACRELAAN, RIGHT JAKARANDA, RIGHT ACACIA, LEFT DISIA, RIGHT ABBOTSDALE ROAD, LEFT Ν7. RIGHT POTSDAM, KOEBERG ROAD, (VIA KILLARNEY) KOEBERG ROAD, RIGHT VOORTREKKER ROAD, RIGHT AROUND SALT RIVER TRAFFIC CIRCLE INTO ALBERT ROAD, NEWMARKET ROAD, STRAND STREET EXT., LEFT BUITEKANT STREET TO CAPE TOWN GOLDEN ACRE. H) CAPE TOWN - MALMESBURY VIA KILLARNEY / KALBASKRAAL / ABBOTSDALE DEPART FROM CAPE TOWN GOLDEN ACRE TO BUITEKANT STREET, RIGHT STRAND STREET. EXT NEWMARKET ROAD, ALBERT ROAD, INTO SALT RIVER TRAFFIC CIRCLE AROUND LEFT VOORTREKKER ROAD, LEFT KOEBERG ROAD, (VIA KILLARNEY) KOEBERG ROAD, POTSDAM LEFT N7 RIGHT ABBOTSDALE ROAD, LEFT DISIA LEFT JARKANDA, RIGHT ACRELAAN, RIGHT FRAISIA, RIGHT GARDENIA LEFT HIVICUS, RIGHT LEEUBEKKIE, RIGHT HANEKOM, LEFT GARDENIA, LEFT IRIS RIGHT UNKNOWN STREET, RIGHT JAKARANDA, RIGHT ZAMIA STREET, TO MALMESBURY TERM. I) MALMESBURY - PHILIDELHIA ***** DEPART MALMESBURY TERMINUS VIA MALMESBURY MAIN ROAD, LEFT OLD MAMRE / DARLING ROAD, LEFT PHILAPDELPHIA ROAD TO PHILADELPHIA TERMINUS. J) PHILADELPHIA - MALMESBURY DEPART FROM RIGHT PHILAPDELPHIA ROAD TO PHILADELPHIA TERMINUS, RIGHT OLD MAMRE/DARLING ROAD, MALMESBURY TERMINUS VIA MALMESBURY MAIN ROAD. K) MALMESBURY - DASSENBERG VIA ABBOTSDALE/KALBASKRAAL DEPART MALMESBURY TERMINUS IN ZAMIA STREET, LEFT JAKARANDA, LEFT UNKNOWN STREET, LEFT IRIS, RIGHT GARDENIA, RIGHT HANEKOM, LEFT LEEUBEKKIE, LEFT HIVICUS, RIGHT GARDENIA, LEFT FRAISIA, LEFT ACRELAAN, RIGHT JAKARANDA, RIGHT ACACIA, LEFT DISIA, RIGHT ABBOTSDALE ROAD, RIGHT N7 LEFT DASSENBERG MAIN ROAD TO DASSENBERG TERMINUS L) DASSENBERG - MALMESBURY ***** DEPART FROM DASSENBERG TERM TO DASSEBERG MAIN ROAD, RIGHT DARLING ROAD/OLD MAMRE INTO MALMESBURY ROAD, VIA MALMESBURY. M) MALMESBURY - DASSENBERG

DEPART MALMESBURY TERMINUS VIA MALMESBURY ROAD LEFT INTO OLD MAMRE/DARLING ROAD, LEFT DASSENBERG MAIN ROAD TO DASSENBERG TERMINUS. N) CHATSWORTH VIA DASSENBERG - MALMESBURY DEPART CHATSWORTH TERMINUS IN QUEENS ROAD, LEFT HUDSONSEN ROAD, RIGHT 1ST AVENUE, LEFT MALMESBURY ROAD, RIGHT LINKS, RIGHT MOUNTVIEW ROAD, RIGHT 2ND AVENUE, LEFT ABBOT STREET, RIGHT 5TH AVENUE INTO CHATSWORTH MAIN ROAD, LEFT DASSENBERG MAIN ROAD, LEFT N7, VIA MALMESBURY ROAD TO MALMESBURY TERMINUS. O) MALMESBURY - CHATSWORTH VIA DASSENBERG ***** DEPART FROM MALMESBURY TERMINUS TO MALMESBURY ROAD VIA N7 RIGHT DASSENBERG MAIN ROAD, RIGHT CHARTWORTH MAIN ROAD, INTO 5TH AVENUE, LEFT ABBOT STREET. RIGHT 2ND AVENUE LEFT MOUNTVIEW ROAD LEFT LINKS, LEFT MALMESBURY ROAD, RIGHT 1ST AVENUE, LEFT HUDSONSEN ROAD, RIGHT QUEENS ROAD, IN CHATWORTH TERM. P) DARLING - MALMESBURY DEPART DARLING TERMINUS IN 17TH AVENUE, LEFT DURBAN ROAD, LEFT CALEDON, RIGHT CHURCH STREET, LEFT INTO OLD MAMRE/DARLING STREET, LEFT MALMESBURY ROAD TO TERMINUS. O) MALMESBURY - DARLING ****************** DEPART FROM TERMINUS TO MALMESBURY RIGHT DARLING/OLD MAMRE INTO RIGHT CHURCH STREET LEFT CALEDON, RIGHT DURBAN ROAD, RIGHT 17TH AVENUE DARLING TERMINUS. MALMESBURY - CAPE TOWN NOT MORE THAN 15 RESIDENTS OF MALMESBURY AND KALBASKRAAL AND RESIDENTS OF MALMESBURY, ABBOTSDALE, KALBASKRAAL AND VAN SCHOORSDRIF - EMPLOYED OR AT SCHOOL IN CAPE TOWN AND VICINITY - BETWEEN WESBANK, MALMESBURY AND THE STATION DECK, CAPE TOWN VIA - THE SAME ROUTE. ABBOTSDALE - CAPE TOWN ***** FROM MALMESBURY ALONG NATIONAL ROAD, AS FAR AS ROAD LEADING TO ABBOTSDALE. THEN THROUGH ABBOTSDALE AND KALBASKRAAL BACK INTO AND ALONG THE NATIONAL ROAD, TYGERVALLEY ROAD, KOEBERG ROAD, THROUGH MILNERTON AND BROOKLYN INTO MAITLAND THEN VIA VOORTREKKER ROAD, ALBERT ROAD, RUSSEL STREET, SIR LOWRY ROAD AND PIROW STREET, TO TERMINAL POINT ON THE CAPE TOWN STATION DECK. RETURNING VIA THE SAME ROUTE AS FAR AS THE TERMINAL POINT IN ABBOTSDALE, THEN BACK ONTO AND ALONG THE OLD CAPE TOWN/MALMESBURY ROAD INTO MALMESBURY. PHILADELPHIA - CAPE TOWN FROM MALMESBURY ALONG THE OLD MALMESBURY/CAPE TOWN ROAD AS FAR AS THE ROAD LEADING INTO ABBOTSDALE - RETURNING TO MALMESBURY VIA THE SAME ROUTE AND THEN VIA NATIONAL ROAD, THROUGH PHILADELPHIA TO VAN SCHOORSDRIFT, THEN VIA STEELWATER AND KALKFONTEIN, BACK ONTO AND ALONG THE NATIONAL ROAD AND KOEBERG ROAD, THROUGH MILNERTON INTO MAITLAND, THEN VIA VOORTREKKER ROAD, ALBERT ROAD, RUSSEL STREET, SIR LOWRY ROAD AND PIROW STREET TO TERMINAL

POINT ON THE CAPE TOWN STATION DECK. RETURNING VIA THE SAME ROUTE AS FAR AS THE TERMINAL POINT IN ABBOTSDALE THEN BACK ONTO AND ALONG THE NATIONAL ROAD INTO MALMESBURY. KALBASKRAAL - CAPE TOWN FROM MALMESBURY ALONG OLD MALMESBURY/CAPE TOWN ROAD INTO ABBOTSDALE THEN RETURNING TO AND ALONG SAME ROAD THROUGH KALBASKRAAL ONTO AND ALONG THE NATIONAL ROAD, TIGERVALLEY ROAD AND KOEBERG ROAD, THROUGH MILNERTON INTO MAITLAND THEN VIA VOORTREKKER ROAD, ALBERT ROAD, RUSSEL STREET, SIR LOWRY ROAD, PIROW STREET TO TERMINAL POINT ON THE CAPE TOWN STATION DECK. RETURNING VIA THE SAME ROUTE. MALMESBURY - CAPE TOWN (NATIONAL ROAD) FROM MALMESBURY ALONG NATIONAL ROAD AND KOEBERG ROAD, THROUGH MILNERTON INTO MAITLAND THEN VIA VOORTREKKER ROAD, ALBERT ROAD, RUSSEL STREET, SIR LOWRY ROAD, PIROW STREET TO TERMINAL POINT ON THE CAPE TOWN STATION DECK. RETURN VIA THE SAME ROUTE. MAMRE - CAPE TOWN (VIA PELLA) -***** FROM MAMRE VIA MAMRE LOCAL ROAD, DARLING ROAD AND MISSION ROAD TO PELLA, BACK ONTO AND ALONG THE DARLING ROAD AND CAPE TOWN/MALMESBURY NATIONAL ROAD, ALONG NATIONAL ROAD AND KOEBERG ROAD THROUGH POTSDAM, KILLARNEY, MILNERTON AND BROOKLYN ONTO VOORTREKKER ROAD, NEWMARKET STREET, RUSSEL STREET, SIR LOWRY ROAD, PIROW STREET, OVER PIROW BRIDGE TO TERMINAL POINT ON CAPE TOWN STATION DECK. RETURN VIA THE SAME ROUTE. MAMRE - CAPE TOWN VIA PELLA, PAARL/CAPE TOWN AND MALMESBURY/CAPE TOWN NATIONAL ROAD: ** FROM MAMRE VIA LOCAL ROAD, DARLING ROAD AND MISSION ROAD INTO PELLA, THEN VIA DARLING ROAD, MALMESBURY/CAPE TOWN NATIONAL ROAD, PAARL/CAPE TOWN NATIONAL ROAD, KOEBERG ROAD, VOORTREKKER ROAD, ALBERT ROAD, NEWMARKET STREET, RUSSEL STREET, SIR LOWRY ROAD, PIROW STREET OVER PIROW BRIDGE TO CAPE TOWN STATION DECK. RETURN VIA THE SAME ROUTE. MAMRE - CAPE TOWN (VIA MELKBOSSTRAND) ******************************** FROM MAMRE VIA MAMRE LOCAL ROAD AND DARLING ROAD TO ITS INTERSECTION WITH CAPE TOWN/DARLING ROAD, ALONG MELKBOSSTRAND/DARLING ROAD TO MELKBOSSTRAND, THEN ALONG THE COAST ROAD TO BLOUBERGSTRAND, THEN VIA KILLARNEY, MILNERTON AND BROOKLYN ONTO VOORTREKKER ROAD AT MAITLAND, CONTINUING ALONG VOORTREKKER ROAD, ALBERT ROAD, NEWMARKET STREET, RUSSEL STREET, SIR LOWRY ROAD, PIROW STREET OVER PIROW BRIDGE TO TERMINAL POINT ON THE CAPE TOWN STATION DECK. RETURN VIA THE SAME ROUTE. MAMRE - CAPE TOWN (VIA DASSENBERG, CHATSWORTH AND ADDERLEY ROAD) FROM MAMRE VIA SAXONWORLD, CHATSWORTH AND DASSENBERG ONTO NATIONAL ROAD, THEN VIA PHILADELPHIA, ADDERLEY ROAD, DURBANVILLE, BELLVILLE, VOORTREKKER ROAD, ALBERT ROAD, NEWMARKET STREET, RUSSEL STREET, SIR LOWRY ROAD, PIROW STREET OVER PIROW BRIDGE TO TERMINAL POINT ON THE CAPE TOWN STATION DECK. RETURN VIA THE SAME ROUTE. DARLING - MAMRE - CAPE TOWN (VIA PAARDEN EILAND) FROM TERMINAL POINT AT THE ENTRANCE TO THE TOWNSHIP AT DARLING, THROUGH MAMRE ALONG DARLING ROAD TO ITS JUNCTION WITH THE MALMESBURY/CAPE TOWN

NATIONAL ROAD, THEN VIA POTSDAM, KILLARNEY, MILNERTON, KOEBERG ROAD, WYATT STREET (PAARDEN EILAND) SECTION STREET, MARINE DRIVE, TABLE BAY BOULEVARD (WOODSTOCK), LOWER CHURCH STREET, NEW MARKET STREET, RUSSEL STREET, SIR LOWRY ROAD, PIROW STREET, PIROW BRIDGE TO TERMINAL POINT ON CAPE TOWN STATION DECK. RETURN VIA THE SAME ROUTE. NYANGA/GUGULETU TO CALTEX REFINERY/POTSDAM ************************************ FROM NYANGA TERMINUS VIA GUGULETU AND ROADS NY6 AND NY1 TO KLIPFONTEIN ROAD THEN VIA: (A) VANGUARD DRIVE (AND LANGA) AND GUNNERS CIRCLE; AND/OR (B) NYANGA WEST ROAD, BOUNDARY ROAD, VANGUARD DRIVE, MALMESBURY NATIONAL ROAD TO CALTEX (AFRICA) LIMITED REFINERY AND POTSDAM AND RETURN VIA THE SAME ROUTE. MFULENI TO KUILS RIVER STATION VIA BLACKHEATH STATION: ROUTE A:- FROM MFULENI TOWNSHIP VIA UNNAMED ACCESS ROAD. FROM TOWNSHIP, UNNAMED ROAD, UNNAMED ROAD, UNNAMED ROAD, UNNAMED ROAD, UNNAMED ROAD, UNNAMED ROAD, MAIN ROAD, CAMPAGNE STREET, FABRIEK STREET, UNNAMED ROAD, SAMMY ROAD, STATION ROAD. RETURN VIA THE SAME ROUTE. ROUTE B - MFULENI TO KUILS RIVER STATION VIA NOOIENSFONTEIN ROAD - FROM MFULENI TOWNSHIPS VIA UNNAMED ROAD. FROM TOWNSHIPS, UNNAMED ROAD, NOOIENSFONTEIN ROAD, RAILWAY BRIDGE, DE KUILERN STREET, MURRAY STREET, UNNAMED ROAD, SAMMY ROAD, STATION ROAD. RETURN VIA THE SAME ROUTE. ROUTE C: - MFULENI - NYANGA AND GUGULETU - FROM MFULENI VIA UNNAMED ROAD, THEN ALONG OLD STRAND - CAPE TOWN ROAD TO ITS JUNCTION WITH NATIONAL ROAD N2 AT SWARTKLIP JUNCTION. THEN VIA NATIONAL ROAD N2 AS FAR AS BORCHARDS QUARRY ROAD. THEN ALONG BORCHARDS QUARRY ROAD, NY108, OWEN DRIVE, MILLERS STREET, ZWELITSHA DRIVE, SITHANDATU AVENUE, TERMINUS STREET, NY78, NY1, NY109 TO TERMINUS AT HEIDEVELD STATION. RETURN JOURNEY VIA THE SAME ROUTE. ROUTE D - MFULENI - FAURE - FROM MFULENI VIA UNNAMED ROAD THEN ALONG OLD CAPE TOWN - STRAND ROAD AS FAR AS FAURE. RETURN VIA THE SAME ROUTE. KHAYELITSHA - SOMERSET WEST FROM KHAYELITSHA BUS TERMINUS VIA KHAYELITSHA, LINK ROAD TO SITE C (SITE SERVICE CAMP), THROUGH SITE C TO SWARTKLIP ROAD, RIGHT ONTO KUILS RIVER FREEWAY, ONTO N2 TOWARDS SOMERSET WEST, LEFT R44, RIGHT MAIN ROAD, RIGHT CHURCH STREET TO SOMERSET WEST BUS TERMINUS. RETURN OVER THE REVERSE OF THE ABOUT ROUTE. ATLANTIS ****** A) ATLANTIS - SAXONSEA (INTERNAL) ***************************** FROM C/O STARKE AND C. UYS VIA C UYS, KERRIA STREET, GARDENIA STREET, OVER CHAREL UYS STREET INTO GARDENIA STREET, GROSVENORE, PALMER, MEERMIN, REYGERSDAL, CHAREL UYS, SAMPSON RIGHT AROUND WESFLEUR, ANNA LANE VIA GROSVENOR TO SAXONSEA TERMINUS AND RETURN. B) ATLANTIS - CNR HEIN AND KLIPFONTEIN ROAD, CAPE TOWN METROPOLITAN AREA ** DEPART SAXONSEA TERMINUS, GROSVENOR, ANNA LANE, BRUTUS, CHAREL UYS, REYGERSDAL, MEERMIN, PALMER AVENUE, GROSVENOR INTO GARDENIA, KERRIA, CHAREL

UYS, DASSENBERG DRIVE, WESTCOAST ROAD, BLAAUWBERG (VIA TABLE VIEW SHOPPING CENTRE), KOEBERG ROAD, (VIA KILLARNEY TERMINUS), MONTAGUE DRIVE, BOSMANDAM ROAD, N7, VANGUARD DRIVE, KLIPFONTEIN ROAD, HEINS ROAD, LANSDOWNE ROAD, OTTERY ROAD, LONEDOWN ROAD, STONELANDS ROADS, SURREN ROAD, HANOVER PARK TERMINUS AND RETURN. C) ATLANTIS (WESFLEUR) - MAMRE AND RETURN ***** FROM A.D.E. VIA WILLIAM GOURLAY, CHARLES PIERS, NIEL HARE ROAD, JOHN VAN NIEKERK STREET, CHAREL UYS DRIVE, CHRISTOPHER STARKE, CHAREL UYS DRIVE, OLD MAMRE/DARLING ROAD, MAMRE MAIN ROAD, AROUND TRAFFIC CIRCLE, ENON ROAD, PARADISE ROAD, SILVERSTREAM ROAD, TO CNR. OLD MAMRE/DARLING ROAD AND RETURN. D) ATLANTIS (WESFLEUR) - MALMESBURY AND RETURN FROM A.D.E. VIA WILLIAM GOURLAY, CHARLES PIERS, NIEL HARE ROAD, JOHN VAN NIEKERK STREET, CHAREL UYS, JOHAN VAN NIEKERK STREET, CHRISTOPHER STARKE, CHAREL UYS, MELKBOS STREET (ATLANTIS INDUSTRIA), KLEIN DASSENBERG DRIVE, Ν7 TOWARDS KALBASKRAAL ROAD, ONTO KALBASKRAAL ROAD, N7, ABBOTSDALE ROAD, DISIA STREET, ACACIA STREET, JAKARANDA STREET, ACRELAAN, FRAISIA STREET, GARDENIA STREET, HIVICUS STREET, LEEUBEKKIE STREET, HANEKOM STREET, GARDENIA STREET, IRIS STREET, JAKARANDA STREET, ZAMIA STRAAT, MALMESBURY TERMINUS AND RETURN. TO AND FROM MITCHELLS PLAIN ***** A) MITCHELLS PLAIN - NYANGA STATION FROM THE TERMINUS IN MITCHELLS PLAIN (TOWN CENTRE), EISLEBEN ROAD OR WELTEVREDEN ROAD, LANSDOWNE ROAD, DUINEFONTEIN ROAD, NYANGA STATION AND RETURN. B) MITCHELLS PLAIN - MANNENBERG TERMINUS MITCHELLS PLAIN TERMINUS (TOWN CENTRE), EISLEBEN ROAD OR WELTEVREDEN ROAD. LANSDOWNE ROAD, VYGEKRAAL STREET, MANENBERG TERMINUS AND RETURN. C) MITCHELLS PLAIN - BLUE WATERS HOLIDAY RESORT FROM TERMINUS IN MITCHELLS PLAIN (TOWN CENTRE), VIA SWARTKLIP ROAD TO THE MUNICIPAL OFFICE IN BLUE WATERS HOLIDAY RESORT AND RETURN. D) MITCHELLS PLAIN - SWARTKLIP INDUSTRIA ***** FROM TERMINUS IN MITCHELLS PLAIN (TOWN CENTRE) VIA MORGENSTER TO THE TERMINUS AT SWARTKLIP INDUSTRIA AREA AND RETURN. E) MITCHELLS PLAIN - CROSSROADS ***** FROM TERMINUS IN MITCHELLS PLAIN (TOWN CENTRE) VIA EISLEBEN ROAD TO TERMINUS IN CROSSROADS AND RETURN. F) MITCHELLS PLAIN TERMINUS - MITCHELLS PLAIN RAILWAY STATION BETWEEN TERMINUS IN MITCHELLS PLAIN (TOWN CENTRE) AND THE RAILWAY STATION IN MITCHELLS PLAIN AND RETURN. G) MITCHELLS PLAIN INTERNAL ROUTE

LENTEGEUR STATION BUS TERMINUS, LAVENDER ROAD, MERRYDALE ROAD, SNAPDRAGON ROAD, EISLEBEN ROAD, EROS WAY, MITCHELL AVENUE, MORGENSTER ROAD, WESTGATE MALL, MORGENSTER ROAD, DAGBREEK STREET, PARK ROAD, THE CEDARS, WELTEVREDEN, SPINE ROAD, CARAVELLE ROAD, MERRYDALE ROAD, SPINE ROAD, KATDORING STREET 6TH AVENUE 7TH AVENUE, TOWN CENTRE TERMINUS AND RETURN. H) STRANDFONTEIN - BUCK ROAD TERMINUS *********************************** FROM STRANDFONTEIN (SUBURB OF MITCHELLS PLAIN) VIA STRANDFONTEIN ROAD, FIFTH AVENUE TO BUCK ROAD TERMINUS AND RETURN. I) STRANDFONTEIN - HANOVER PARK TERMINUS FROM STRANDFONTEIN (SUBURB OF MITCHELLS PLAIN) VIA STRANDFONTEIN ROAD, WETTON CIRCLE, LANSDOWNE ROAD TO HANOVER PARK TERMINUS AND RETURN TO STRANDFONTEIN. J) STRANDFONTEIN - MUIZENBERG ***** FROM STRANDFONTEIN (SUBURB OF MITCHELLS PLAIN) VIA BADEN POWELL DRIVE, ROYAL ROAD, BEACH ROAD TO ATLANTIC ROAD TERMINUS, MUIZENBERG AND RETURN VTA THE SAME ROUTE. K) MITCHELLS PLAIN - ATHLONE INDUSTRIA FROM MITCHELLS PLAIN (TOWN CENTRE) VIA WELTEVREDEN ROAD, LANSDOWNE ROAD, VANGUARD DRIVE, NEW TURFHALL ROAD, DAVID STREET, NOLL STREET, ANGELA STREET AND CLAUDE STREET TO ATHLONE INDUSTRIA AND RETURN VIA THE SAME ROUTE. THE FOLLOWING CONDITIONS ARE IMPOSED ON THIS OPERATING LICENCE IN RESPECT OF SCHEDULED BUS SERVICES. THE OPERATING LICENCE IS ISSUED FOR A PERIOD OF FIVE YEARS OR UNTIL THE CURRENT INTERIM CONTRACT IS REPLACED BY A NEGOTIATED CONTRACT (ENTERED INTO BETWEEN THE CITY OF CAPE TOWN AND THE GOLDEN ARROW BUS SERVICES) AS CONTEMPLATED IN SECTION 41 OF THE NATIONAL LAND TRANSPORT ACT (ACT 5 OF 2009), WHICHEVER OCCURS FIRST. WHERE THE INTERIM CONTRACT BETWEEN THE PROVINCIAL GOVERNMENT AND THE OPERATING LICENCE HOLDER (INCLUDING ALL ADDENDUMS TO THIS CONTRACT) IS TERMINATED, THE OPERATING LICENCE WILL BE CANCELLED SUMMARILY. WHERE THE INTERIM CONTRACT IS AMENDED SO AS TO CHANGE THE AUTHORITY CONVEYED BY THE OPERATING LICENCE, OR TO EXTEND THE DURATION OF THE CONTRACT, THE PROVINCIAL REGULATORY ENTITY MUST AMEND THE OPERATING LICENCE ACCORDINGLY. THE SERVICE TO WHICH THE OPERATING LICENCE RELATES MUST BE PROVIDED IN ACCORDANCE WITH THE VEHICLE OPERATOR AGREEMENT ENTERED INTO BETWEEN THE PROVINCIAL GOVERNMENT AND THE OPERATING LICENCE HOLDER. CHARTER SERVICE * * * * * * * * * * * * 1.FROM POINTS WITHIN A RADIUS OF 20 KM FROM THE OPERATOR'S PLACE OF BUSINESS AT CHRISTOPHER STARK ROAD, ATLANTIS TO PLACES SITUATED WITHIN AN AREA WITH A RADIUS OF 240 KILOMETRES AND RETURN. 2.FROM POINTS WITHIN A RADIUS OF 67 KM FROM THE OPERATOR'S PLACE OF BUSINESS AT 103 BOFORS CIRCLE, EPPING INDUSTRIA TO PLACES SITUATED WITHIN AN AREA WITH A RADIUS OF 240 KILOMETRES AND RETURN. 3. FROM POINTS WITHIN THE MAGISTERIAL DISTRICTS OF BELLVILLE, CAPE TOWN, SIMONSTOWN, WYNBERG, GOODWOOD, KUILS RIVER AND BRACKENFELL TO PLACES SITUATED WITHIN AN AREA WITH A RADIUS OF 240 KILOMETRES AND RETURN

4. FROM POINTS WITHIN A RADIUS OF 20KM FROM MAMRE TO PLACES SITUATED WITHIN AN AREA WITH A RADIUS OF 240 KILOMETRES AND RETURN. CONVEYANCE BY TENDER OR CONTRACT: ***************************** CONVEYANCE UNDERTAKEN AS AND WHEN REQUIRED - THE CONVEYANCE BY CONTRACT OR AGREEMENT WITH ANY INDUSTRIAL OR COMMERCIAL CONCERN ON THE FOLLOWING ROUTES: (A) WITHIN THE MAGISTERIAL DISTRICT OF THE CAPE, BELLVILLE, WYNBERG, GOODWOOD, KUILS RIVER AND SIMONSTOWN OF THE EMPLOYEES IN THE EMPLOY OF SUCH CONCERN BETWEEN RESIDENTIAL AREA AND PLACE OF EMPLOYMENT WITHIN THE MAGISTERIAL DISTRICTS OF THE CAPE, BELLVILLE, WYNBERG, GOODWOOD, KUILS RIVER AND SIMONSTOWN ALONG ANY EXISTING BUS ROUTE OPERATED BY THE HOLDER OR ALONG ANY COMBINATION OF SUCH ROUTES WITH A DEVIATION FROM OR TO POINTS SITUATED ON EXISTING BUS ROUTES TO OR FROM POINTS SITUATED WITHIN A RADIUS OF 3 KM FROM SUCH ROUTES AND RETURN. TIMETABLE: AS AND WHEN REQUIRED. SCALE OF CHARGES: AS CONTRACTED (B) PERSONS ATTENDING SOCIAL FUNCTIONS OR OTHER PLACES OF AMUSEMENT OR SIGHTSEEING TOURS TO PLACES OF INTEREST OR ATTENDING PICNICS AND SPORTS. FROM ANY PLACE SITUATED NOT MORE THAN 2KM FROM ANY OTHER PLACE SITUATED NOT MORE THAN 2 KM FROM AN EXISTING AUTHORISED ROUTE OF THE HOLDER. (C) PERSONS ATTENDING HOSPITALS OR CLINICS FOR THE PURPOSE OF RECEIVING MEDICAL TREATMENT OR UNDERGOING MEDICAL EXAMINATIONS FROM ANY PLACE SITUATED NOT MORE THAN 2 KM FROM ANY EXISTING AUTHORISED ROUTE OR THE HOLDER TO HOSPITALS OR CLINICS SITUATED NOT MORE THAN 2KM FROM AN EXISTING AUTHORISED ROUTE OF THE HOLDER AND RETURN. GENERIC CONDITIONS IMPOSED ON THIS OPERATING LICENCE IN TERMS OF SECTION 57(5) OF THE NLTA 5/2009: A).THAT THE SERVICE AUTHORIZED BY THE OPERATING LICENCE IS PROVIDED WITH Α VEHICLE THAT IS AT ALL TIMES COMPLIANT WITH THE CONDITIONS OF THE NATTONAL. ROAD TRAFFIC ACT (93 OF 1996) AND THE NATIONAL LAND TRANSPORT ACT (ACT 5 OF 2009). B).THAT THE SERVICE AUTHORIZED BY THE OPERATING LICENCES IS AT ALL TIMES PROVIDED IN A MANNER THAT IS SAFE FOR PASSENGERS AND THAT PASSENGERS ARE AT ALL TIMES TREATED WITH RESPECT AND DIGNITY. C).THAT THE OPERATING LICENCE ONLY BE USED IN RESPECT OF THE VEHICLE SPECIFIED THEREIN. D).THE OPERATOR MUST ENSURE THAT THE DRIVER OF THE VEHICLE SPECIFIED IN THE OPERATING LICENCE IS PROPERLY LICENCED AND HOLD THE REQUIRED PROFESSIONAL DRIVING PERMIT (PRDP). E).THAT THE OPERATOR AND HIS OR HER AUTHORISED EMPLOYEES ALWAYS MAINTAIN GOOD RELATIONS WITH THE GOVERNMENT DEPARTMENTS. F). THE OPERATOR OR HIS OR HER AUTHORISED EMPLOYEES MAY NOT THREATEN OR INTIMIDATE ANY PERSON OR FELLOW OPERATORS. G).WHERE THE OPERATOR OR HIS OR HER AUTHORISED EMPLOYEES IS INVOLVED IN

VIOLENT CONFRONTATIONS, THE OPERATING LICENCE WILL BE SUMMARILY CANCELLED USING THE PROVISIONS OF SECTION 79 OF THE NLTA. H).THE OPERATOR AND HIS OR HER AUTHORISED EMPLOYEES MAY NOT DISRUPT ANY GOVERNMENT MEETINGS. I).THE VEHICLE SPECIFIED IN THIS OPERATING LICENCE IS REGISTERED IN THE NAME OF THE OPERATING LICENCE HOLDER J).A DUPLICATE ORIGINAL OPERATING LICENCE MARKED "FOR THE FILE" HAS BEEN ISSUED FOR THE SAME VEHICLE. THE SERIAL NUMBER OF THIS FACE VALUE DOCUMENT IS 3440602. THIS DUPLICATE DOCUMENT MUST BE KEPT IN A SAFE PLACE BY THE OPERATOR (NOT IN THE VEHICLE) AND CANNOT BE USED TO PROVIDE ANY FORM OF PUBLIC TRANSPORT SERVICE. K.WHERE THE ORIGINAL OPERATING LICENCE "MARKED FOR THE VEHICLE" IS LOST OR DAMAGED, THE HOLDER MUST IMMEDIATELY APPLY FOR A DUPLICATE OPERATING LICENCE. THE DUPLICATE ORIGINAL OPERATING LICENCE MARKED "FOR THE FILE" MAY HOWEVER BE USED BY THE OPERATOR DURING COURT CASES TO SHOW THAT THE VEHICLE IS LINKED TO A VALID OPERATING LICENCE. L).WHERE THE DUPLICATE ORIGINAL OPERATING LICENCE MARKED "FOR THE FILE" TS USED TO PROVIDE A PUBLIC TRANSPORT SERVICE WITH A VEHICLE NOT SPECIFIED THEREIN (DIFFERENT REGISTRATION, CHASSIS OR ENGINE NUMBER), THE OPERATING LICENCE WILL BE SUMMARILY WITHDRAWN USING THE PROVISIONS OF SECTION 79 OF THE NATIONAL LAND TRANSPORT ACT (ACT NO.5 OF 2009). IN SUCH CASES, THE OPERATOR WILL HAVE TO SURRENDER BOTH ORIGINAL OPERATING LICENCES AS WELL AS DISTINGUISHING MARKS RELATING TO THE SERVICE. OP.8246962. (2) G.A.B.S. (PTY) LTD ID NO 920123407. (3) DISTRICT: GANYESA. POSTAL ADDRESS: P.O. BOX 1795, CAPE TOWN, 8000. (4) NEW APPLICATION. (5) 1 X 91 PASSENGERS. (6) THE CONVEYANCE OF OTHER. (7) AUTHORITY: BUS ROUTES: ******** PASSENGERS AND THEIR PERSONAL EFFECTS, LUGGAGE AND PARCELS WITHIN THE MAGISTERIAL DISTRICTS OF THE CAPE, WYNBERG, BELLVILLE, SIMONSTOWN, GOODWOOD AND KUILSRIVER AND PASSENGERS AND THEIR PERSONAL EFFECTS, LUGGAGE AND PARCELS OVER THE FOLLOWING ROUTES CITY - BLOUBERG - MELKBOSSTRAND - FROM RIEBEECK STREET, ADDERLEY STREET, HEERENGRACHT, HERTZOG BOULEVARD, PIROW STREET, NATIONAL ROAD, MARINE DRIVE, PAARDEN ISLAND ROAD, CARLISLE STREET, NEPTUNE STREET, SERVICE ROAD, SECTION STREET, KOEBERG ROAD TO KILLARNEY, THEN BLOUBERG MAIN ROAD, OTTO DU PLESSIS DRIVE, SIR DAVID BAIRD DRIVE, BLOUBERG, THEN ALONG SIR BAIRD DRIVE, OTTO DU PLESSIS DRIVE, 11TH AVENUE (MELKBOSSTRAND), MOSTERT STREET, TO TERMINUS ΤN 6TH AVENUE: RETURNING VIA 6TH AVENUE, OTTO DU PLESSIS DRIVE, THEN SAME ROUTE AS FAR AS HEERENGRACHT, HANS STRIJDOM AVENUE, LONG STREET TO RIEBEECK STREET. SCOTTSDENE (KRAAIFONTEIN) - HOCROFT FARM - DURBANVILLE

FROM SCOTTSDENE (KRAAIFONTEIN) ALONG THE OLD PAARL ROAD LEFT INTO AND ALONG THE FISANTEKRAAL - AGTER PAARL ROAD THEN LEFT INTO AND ALONG THE MALMESBURY - DURBANVILLE ROAD TO A TERMINAL POINT IN DURBANVILLE. RETURN VIA THE SAME ROUTE. BELLVILLE STATION - KRAAIFONTEIN - SCOTTSDENE AND DE NOVO FROM BLANCKENBERG STREET AND/OR CHARL MALAN STREET ALONG RAILWAY STREET, WILSHAMER STREET, CHARL MALAN STREET, DURBAN STREET, VOORTREKKER ROAD, OLD PAARL ROAD, AS FAR AS DE NOVO - RETURNING VIA OLD PAARL ROAD, VOORTREKKER ROAD, DURBAN STREET, RAILWAY STREET, BLANCKENBERG STREET AND WILSHAMMER STREET TO CHARL MALAN STREET. BELLVILLE STATION - BLACKHEATH - LAYMORE FARM FROM BELLVILLE STATION, VIA SOUTH STREET, BLANCKENBERG STREET, WILSHAMMER STREET, CHARL MALAN STREET, VOORTREKKER ROAD, STRAND ROAD, STATION ROAD TO KUILS RIVER STATION, RETURNING TO STRAND ROAD AND CONTINUING AS FAR AS: A. JUNCTION OF WIMBLEDON ROAD, THEN ALONG WIMBLEDON ROAD TO B.M.C. MOTOR COMPANY WORKS, RETURNING VIA SAME ROUTE TO BELLVILLE STATION. B. LAYMORE FARM, RETURNING VIA SAME ROUTE TO BELLVILLE STATION. EERSTE RIVER - KLEINVLEI FROM EERSTE RIVER STATION VIA THE STRAND ROAD THEN ALONG KLEINVLEI STREET AND KEEROM STREET TO A POINT AT THE END OF THE EXISTING KEEROM STREET NEAR ITS INTERSECTION WITH PROTEA AVENUE. RETURN VIA THE SAME ROUTE TO EERSTE RIVER STATION. MOWBRAY - CALTEX REFINERY - POTSDAM FROM MOWBRAY VIA DURBAN ROAD, KLIPFONTEIN ROAD, ATHLONE, KLIPFONTEIN ROAD, VANGUARD DRIVE, GUNNERS CIRCLE, VANGUARD DRIVE AND BOUNDARY ROAD AND MALMESBURY NATIONAL ROAD (N7), TO CALTEX (AFRICA) LIMITED REFINERY AND POTSDAM. KILLARNEY - NUCLEAR POWER STATION AT DUINEFONTEIN FROM THE CAMBRIDGE HOTEL, MILNERTON VIA KOEBERG ROAD TO KILLARNEY THEN VIA BLOUBERG MAIN ROAD, OTTO DU PLESSIS DRIVE, SIR DAVID BAIRD DRIVE, BLOUBERG THEN ALONG SIR DAVID BAIRD DRIVE, OTTO DU PLESSIS DRIVE, 11TH AVENUE (MELKBOSSTRAND) MOSTERT STREET AS FAR AS MELKBOSSTRAND TERMINUS IN 6TH AVENUE THEN ALONG THE DUINEFONTEIN ROAD AS FAR AS THE NUCLEAR POWER STATION AT DUINEFONTEIN. RETURN VIA THE SAME ROUTE. HANOVER PARK - FIRGROVE (DIRECT) ***** FROM FIRGROVE STATION ROAD, INTO VOORTREKKER ROAD PASS FAURE STATION, LEFT INTO THE STELLENBOSCH NATIONAL ROAD, RIGHT INTO OLD STRAND ROAD, LEFT INTO THE KUILS RIVER NATIONAL ROAD, RIGHT INTO THE SWARTKLIP ROAD, OVER THE RAILWAY CROSSING TO CROSSROADS AT PHILIPPI. ALONG LANSDOWNE ROAD INTO HANOVER PARK AVENUE, SURRAN ROAD, STONELANDS ROAD, LONSTON ROAD, TO A

TERMINAL POINT IN LANSPORT ROAD, HANOVER PARK TERMINUS. RETURN VIA THE SAME ROUTE. FIRGROVE - HANOVER PARK (VIA COAST ROAD) ************************************* FROM FIRGROVE STATION VIA OLD STRAND ROAD LEFT INTO AND ALONG STELLENBOSCH ROAD OVER NATIONAL ROAD (N2) BRIDGE INTO THE COASTAL ROAD (BADEN POWELL DRIVE) RIGHT INTO AND ALONG SWARTKLIP ROAD LEFT INTO LANSDOWNE ROAD RIGHT INTO HEIN ROAD LEFT INTO LANSDOWNE ROAD AS FAR AS HANOVER PARK TERMINUS. RETURN VIA THE SAME ROUTE. DASSENBERG - KILLARNEY FROM DASSENBERG - SIDING AND CHATSWORTH ALONG THE LOCAL ROAD TO ITS INTERSECTION WITH CAPE TOWN/MALMESBURY NATIONAL ROAD (N7) ALONG THE NATIONAL ROAD TO ITS INTERSECTION WITHIN THE ROAD LEADING TO POTSDAM. THROUGH POTSDAM TO AN INTERCHANGE POINT AT KILLARNEY. RETURN VIA SAME ROUTE. KILLARNEY - HANOVER PARK ***** FROM KILLARNEY VIA KOEBERG ROAD, PLATTERKLOOF ROAD, MALMESBURY NATIONAL ROAD (N7), VANGUARD DRIVE, HEIN ROAD AND LANSDOWNE ROAD TO HANOVER PARK TERMINUS. RETURN VIA SAME ROUTE. DASSENBERG SIDING - CAPE TOWN VIA NATIONAL ROAD FROM DASSENBERG SIDING VIA CHATSWORTH AND GROENRIVIER ONTO AND ALONG THE NATIONAL ROAD (N7), KOEBERG ROAD, VOORTREKKER ROAD, ALBERT ROAD, RUSSEL STREET, SIR LOWRY ROAD, PIROW STREET OVER PIROW BRIDGE TO TERMINAL POINT ON THE CAPE TOWN GOLDEN ACRE. RETURN VIA THE SAME ROUTE, SUBJECT TO THE CONDITION THAT ON THE FORWARD JOURNEY TO CAPE TOWN NO PASSENGERS BE PICKED UP ALONG THE NATIONAL ROAD (N7) AND ON THE RETURN JOURNEY FROM CAPE TOWN NO PASSENGERS BE SET DOWN ALONG THE NATIONAL ROAD (N7). MALMESBURY ROUTE DESCRIPTION: ***** A) MALMESBURY VIA ABBOTSDALE/KILLARNEY - CAPE TOWN DEPART MALMESBURY TERMINUS IN ZAMIA STREET, LEFT JAKARANDA, LEFT UNKNOWN STREET, LEFT IRIS, RIGHT GARDENIA, RIGHT HANEKOM, LEFT LEEUBEKKIE, LEFT HIVICUS, RIGHT GARDENIA, LEFT FRAISIA, LEFT ACRELAAN, RIGHT JAKARANDA, RIGHT ACACIA, LEFT DISIA, RIGHT ABBOTSDALE ROAD, LEFT N7, RIGHT POTSDAM, KOEBERG ROAD, (VIA KILLARNEY) KOEBERG ROAD, RIGHT VOORTREKKER ROAD, RIGHT AROUND SALT RIVER TRAFFIC CIRCLE INTO ALBERT ROAD, NEWMARKET ROAD, STRAND STREET EXT., LEFT BUITEKANT STREET TO CAPE TOWN, GOLDEN ACRE. B) CAPE TOWN - MALOMESBURY VIA KILLARNEY/ABBOTSDALE DEPART FROM CAPE GOLDEN ACRE, TO BUITEKANT STREET RIGHT STRAND STREET EXT, NEWMARKET ROAD, ALBERT ROAD, INTO SALT RIVER TRAFFIC CIRCLE ARUND LEFT VOORTREKKER ROAD, LEFT KOEBERG ROAD (VIA KILLARNEY) KOEBERG ROAD, POTSDAM, LEFT N7 RIGHT ABBOTDALE ROAD, LEFT DISIA, RIGHT ACACIA, LEFT JAKARANDA, LEFT ACRELAAN RIGHT FRAISIA RIGHT GARDENIA LEFT HIVICUS, RIGHT LEEUBEKKIE RIGHT HANEKOM LEFT GARDENIA, LEFT IRIS, RIGHT UNKNOWN STREET, RIGHT JAKARANDA, RIGHT ZAMIA STREET, TO MALMESBURY TERM. C) CAPE TOWN - WESBANK (MALMESBURY) VIA KILLARNEY/ABBOTSDALE

No. 35418 403

DEPART FROM CAPE TOWN TO BUITEKANT STREET RIGHT, RIGHT STRAND STREET EXT., NEWMARKET ROAD, ALBERT ROAD, INTO SALT RIVER TRAFFIC CIRCLE AROUND LEFT VOORTREKKER ROAD, LEFT KOEBERG (VIA KILLARNEY) KOEBERG ROAD, POTSDAM, LEFT N7 RIGHT ABBOTSDALE ROAD, LEFT DISIA, RIGHT ACACIA, LEFT JAKARANDA, LEFT ACRELAAN, RIGHT FRAISIA, RIGHT GARDENIA, LEFT HIVICUS, RIGHT LEEUBEKKIE, RIGHT HANEKOM, LEFT GARDENIA, LEFT IRIS, RIGHT UNKNOWN STREET, RIGHT JAKARANDA, RIGHT ZAMIA STREET, IN VIA MALMESBURY TERM VIA IRIS ROAD, ALPHA. RIGHT MYRTLE ROAD, RIGHT THEN WESTBANK PARKING AREA. D) WESBANK (MALMESBURY) - CAPE TOWN VIA ABBOTSDALE/KILLARNEY DEPART FROM WESBANK PARKING AREA, THEN LEFT MYRTLE ROAD, RIGHT ALPHA, IRIS ROAD VIA MALMESBURY TERMINUS IN ZAMIA STREET, LEFT JAKARANDA, LEFT UNKNOWN STREET, LEFT IRIS, RIGHT GARDENIA, RIGHT HANEKOM, LEFT LEEUBEKKIE, LEFT HIVICUS, RIGHT GARDENIA, LEFT FRAISIA, LEFT ACRELAAN, RIGHT JAKARANDA, RIGHT ACACIA, LEFT DISIA, RIGHT ABBOTSDALE ROAD, LEFT N7, RIGHT POTSDAM, KOEBERG ROAD, (VIA KILLLARNEY) KOEBERG ROAD, RIGHT VOORTREKKER ROAD, RIGHT AROUND SALT RIVER TRAFFIC CIRCLE INTO ALBERT ROAD, NEWMARKET ROAD, STRAND STREET EXT., LEFT BUITEKANT STREET TO CAPE TOWN GOLDEN ACRE. E) MALMESBURY - A.D.E. VIA ABBOTSDALE/KALBASKRAAL/ATLANTIS IND DEPART MALMESBURY TERMINUS IN ZAMIA STREET, LEFT JAKARANDA, LEFT UNKNOWN STREET, LEFT IRIS, RIGHT GARDENIA, RIGHT HANEKOM, LEFT LEEUBEKKIE, LEFT HIVICUS, RIGHT GARDENIA, LEFT FRAISIA, LEFT ACRELAAN, RIGHT JAKARANDA, RIGHT ACACIA, LEFT DISIA, RIGHT ABBOTSDALE ROAD, LEFT N7, LEFT INTO KALBASKRAAL ROAD, THEN RETURN VIA KALBASKRAAL ROAD TOWARDS N7, THEN TURN LEFT ONTO N7, RIGHT KLEIN DASSENBERG DRIVE, RIGHT MELKBOS (ATLANTIS IND), LEFT CHRISTOPHER STARKE, THEN ACROSS CHAREL UYS INTO CHRISTOPHER STARKE, LEFT JOHN VAN NIEKERK, THEN OVER CHAREL UYS INTO JOHAN VAN NIEKERK, THEN RIGHT NEIL HARE, RIGHT CHARLES PIERS, RIGHT VIA WILLIAM GOURLAY TO A.D.E. F) A.D.E. MALMESBURY VIA ATLANTIS IND/KALBASKRAAL/ABBOTSDALE DEPART FROM A.D.E. TO GOURLAY WILLIAM VIA LEFT CHARLES PIERS, LEFT NEIL HARE, THEN LEFT JOHN VAN NIEKERK, INTO CHAREL UYS, THEN OVER JOHAN VAN NIEKERK, CHRISTOPHER STARKE, INTO CHAREL UYS, THEN CHRISTOPHER STARKE, RIGHT (ATLANTIS IND) MELKBOS LEFT KLEIN DASSENBERG DRIVE, LEFT N7 ONTO TURN RIGHT N7 RIGHT TOWARDS KALBASKRAAL ROAD, VIA THEN RETURN RIGHT ABBOTSDALE ROAD, LEFT DISIA, RIGHT ACACIA, LEFT JAKARANDA, LEFT ACRELAAN, RIGHT FRAISIA, RIGHT GARDENIA, LEFT HIVICUS, RIGHT LEEUBEKKIE RIGHT HANEKOM, LEFT GARDENIA, LEFT IRIS, RIGHT UNKNOWN STREET, JAKARANDA, RIGHT ZAMIA STREET, TO MALMESBURY TERM. G) MALMESBURY VIA ABBOTSDALE/KALBASKRAAL/KILLARNEY - CAPE TOWN DEPART MALMESBURY TERMINUS IN ZAMIA STREET, LEFT JAKARANDA, LEFT UNKNOWN STREET, LEFT IRIS, RIGHT GARDENIA, RIGHT HANEKOM, GARDENIA, RIGHT HANEKOM. LEFT LEEUBEKKIE, LEFT HIVICUS, RIGHT GARDENIA, LEFT FRAISIA, LEFT ACRELAAN, RIGHT JAKARANDA, RIGHT ACACIA, LEFT DISIA, RIGHT ABBOTSDALE ROAD, LEFT Ν7, RIGHT POTSDAM, KOEBERG ROAD, (VIA KILLARNEY) KOEBERG ROAD, RIGHT

VOORTREKKER ROAD, RIGHT AROUND SALT RIVER TRAFFIC CIRCLE INTO ALBERT ROAD, NEWMARKET ROAD, STRAND STREET EXT., LEFT BUITEKANT STREET TO CAPE TOWN GOLDEN ACRE. H) CAPE TOWN - MALMESBURY VIA KILLARNEY / KALBASKRAAL / ABBOTSDALE DEPART FROM CAPE TOWN GOLDEN ACRE TO BUITEKANT STREET, RIGHT STRAND STREET, EXT NEWMARKET ROAD, ALBERT ROAD, INTO SALT RIVER TRAFFIC CIRCLE AROUND LEFT VOORTREKKER ROAD, LEFT KOEBERG ROAD, (VIA KILLARNEY) KOEBERG ROAD, POTSDAM LEFT N7 RIGHT ABBOTSDALE ROAD, LEFT DISIA LEFT JARKANDA, RIGHT ACRELAAN, RIGHT FRAISIA, RIGHT GARDENIA LEFT HIVICUS, RIGHT LEEUBEKKIE, RIGHT HANEKOM, LEFT GARDENIA, LEFT IRIS RIGHT UNKNOWN STREET, RIGHT JAKARANDA, RIGHT ZAMIA STREET, TO MALMESBURY TERM. I) MALMESBURY - PHILIDELHIA ***** DEPART MALMESBURY TERMINUS VIA MALMESBURY MAIN ROAD, LEFT OLD MAMRE/DARLING ROAD, LEFT PHILAPDELPHIA ROAD TO PHILADELPHIA TERMINUS. J) PHILADELPHIA - MALMESBURY DEPART FROM RIGHT PHILAPDELPHIA ROAD TO PHILADELPHIA TERMINUS, RIGHT OLD MAMRE/DARLING ROAD, MALMESBURY TERMINUS VIA MALMESBURY MAIN ROAD. K) MALMESBURY - DASSENBERG VIA ABBOTSDALE/KALBASKRAAL DEPART MALMESBURY TERMINUS IN ZAMIA STREET, LEFT JAKARANDA, LEFT UNKNOWN STREET, LEFT IRIS, RIGHT GARDENIA, RIGHT HANEKOM, LEFT LEEUBEKKIE, LEFT HIVICUS, RIGHT GARDENIA, LEFT FRAISIA, LEFT ACRELAAN, RIGHT JAKARANDA, RIGHT ACACIA, LEFT DISIA, RIGHT ABBOTSDALE ROAD, RIGHT N7 LEFT DASSENBERG MAIN ROAD TO DASSENBERG TERMINUS L) DASSENBERG - MALMESBURY DEPART FROM DASSENBERG TERM TO DASSEBERG MAIN ROAD, RIGHT DARLING ROAD/OLD MAMRE INTO MALMESBURY ROAD, VIA MALMESBURY. M) MALMESBURY - DASSENBERG DEPART MALMESBURY TERMINUS VIA MALMESBURY ROAD LEFT INTO OLD MAMRE/DARLING ROAD, LEFT DASSENBERG MAIN ROAD TO DASSENBERG TERMINUS. N) CHATSWORTH VIA DASSENBERG - MALMESBURY DEPART CHATSWORTH TERMINUS IN QUEENS ROAD, LEFT HUDSONSEN ROAD, RIGHT 1ST AVENUE, LEFT MALMESBURY ROAD, RIGHT LINKS, RIGHT MOUNTVIEW ROAD, RIGHT 2ND AVENUE, LEFT ABBOT STREET, RIGHT 5TH AVENUE INTO CHATSWORTH MAIN ROAD, LEFT DASSENBERG MAIN ROAD, LEFT N7, VIA MALMESBURY ROAD TO MALMESBURY TERMINUS. 0) MALMESBURY - CHATSWORTH VIA DASSENBERG DEPART FROM MALMESBURY TERMINUS TO MALMESBURY ROAD VIA N7 RIGHT DASSENBERG MAIN ROAD, RIGHT CHARTWORTH MAIN ROAD, INTO 5TH AVENUE, LEFT ABBOT STREET, RIGHT 2ND AVENUE LEFT MOUNTVIEW ROAD LEFT LINKS, LEFT MALMESBURY ROAD,

RIGHT 1ST AVENUE, LEFT HUDSONSEN ROAD, RIGHT QUEENS ROAD, IN CHATWORTH TERM. P) DARLING - MALMESBURY DEPART DARLING TERMINUS IN 17TH AVENUE, LEFT DURBAN ROAD, LEFT CALEDON, RIGHT CHURCH STREET, LEFT INTO OLD MAMRE/DARLING STREET, LEFT MALMESBURY ROAD TO TERMINUS. O) MALMESBURY - DARLING DEPART FROM TERMINUS TO MALMESBURY RIGHT DARLING/OLD MAMRE INTO RIGHT CHURCH STREET LEFT CALEDON, RIGHT DURBAN ROAD, RIGHT 17TH AVENUE DARLING TERMINUS. MALMESBURY - CAPE TOWN NOT MORE THAN 15 RESIDENTS OF MALMESBURY AND KALBASKRAAL AND RESIDENTS OF MALMESBURY, ABBOTSDALE, KALBASKRAAL AND VAN SCHOORSDRIF - EMPLOYED OR AT SCHOOL IN CAPE TOWN AND VICINITY - BETWEEN WESBANK, MALMESBURY AND THE STATION DECK, CAPE TOWN VIA - THE SAME ROUTE. ABBOTSDALE - CAPE TOWN FROM MALMESBURY ALONG NATIONAL ROAD, AS FAR AS ROAD LEADING TO ABBOTSDALE, THEN THROUGH ABBOTSDALE AND KALBASKRAAL BACK INTO AND ALONG THE NATIONAL ROAD, TYGERVALLEY ROAD, KOEBERG ROAD, THROUGH MILNERTON AND BROOKLYN INTO MAITLAND THEN VIA VOORTREKKER ROAD, ALBERT ROAD, RUSSEL STREET, SIR LOWRY ROAD AND PIROW STREET, TO TERMINAL POINT ON THE CAPE TOWN STATION DECK. RETURNING VIA THE SAME ROUTE AS FAR AS THE TERMINAL POINT IN ABBOTSDALE, THEN BACK ONTO AND ALONG THE OLD CAPE TOWN/MALMESBURY ROAD INTO MALMESBURY. PHILADELPHIA - CAPE TOWN FROM MALMESBURY ALONG THE OLD MALMESBURY/CAPE TOWN ROAD AS FAR AS THE ROAD LEADING INTO ABBOTSDALE - RETURNING TO MALMESBURY VIA THE SAME ROUTE AND THEN VIA NATIONAL ROAD, THROUGH PHILADELPHIA TO VAN SCHOORSDRIFT, THEN VIA STEELWATER AND KALKFONTEIN, BACK ONTO AND ALONG THE NATIONAL ROAD AND KOEBERG ROAD, THROUGH MILNERTON INTO MAITLAND, THEN VIA VOORTREKKER ROAD, ALBERT ROAD, RUSSEL STREET, SIR LOWRY ROAD AND PIROW STREET TO TERMINAL POINT ON THE CAPE TOWN STATION DECK. RETURNING VIA THE SAME ROUTE AS FAR AS THE TERMINAL POINT IN ABBOTSDALE THEN BACK ONTO AND ALONG THE NATIONAL ROAD INTO MALMESBURY. KALBASKRAAL - CAPE TOWN FROM MALMESBURY ALONG OLD MALMESBURY/CAPE TOWN ROAD INTO ABBOTSDALE THEN RETURNING TO AND ALONG SAME ROAD THROUGH KALBASKRAAL ONTO AND ALONG THE NATIONAL ROAD, TIGERVALLEY ROAD AND KOEBERG ROAD, THROUGH MILNERTON INTO MAITLAND THEN VIA VOORTREKKER ROAD, ALBERT ROAD, RUSSEL STREET, SIR LOWRY ROAD, PIROW STREET TO TERMINAL POINT ON THE CAPE TOWN STATION DECK. RETURNING VIA THE SAME ROUTE. MALMESBURY - CAPE TOWN (NATIONAL ROAD) FROM MALMESBURY ALONG NATIONAL ROAD AND KOEBERG ROAD, THROUGH MILNERTON INTO MAITLAND THEN VIA VOORTREKKER ROAD, ALBERT ROAD, RUSSEL STREET, SIR LOWRY ROAD, PIROW STREET TO TERMINAL POINT ON THE CAPE TOWN STATION DECK.

RETURN VIA THE SAME ROUTE.

MAMRE - CAPE TOWN (VIA PELLA) -******** FROM MAMRE VIA MAMRE LOCAL ROAD, DARLING ROAD AND MISSION ROAD TO PELLA, BACK ONTO AND ALONG THE DARLING ROAD AND CAPE TOWN/MALMESBURY NATIONAL ROAD, ALONG NATIONAL ROAD AND KOEBERG ROAD THROUGH POTSDAM, KILLARNEY, MILNERTON AND BROOKLYN ONTO VOORTREKKER ROAD, NEWMARKET STREET, RUSSEL STREET, SIR LOWRY ROAD, PIROW STREET, OVER PIROW BRIDGE TO TERMINAL POINT ON CAPE TOWN STATION DECK. RETURN VIA THE SAME ROUTE. MAMRE - CAPE TOWN VIA PELLA, PAARL/CAPE TOWN AND MALMESBURY/CAPE TOWN NATIONAL ROAD: ** FROM MAMRE VIA LOCAL ROAD, DARLING ROAD AND MISSION ROAD INTO PELLA, THEN VIA DARLING ROAD, MALMESBURY/CAPE TOWN NATIONAL ROAD, PAARL/CAPE TOWN NATIONAL ROAD, KOEBERG ROAD, VOORTREKKER ROAD, ALBERT ROAD, NEWMARKET STREET, RUSSEL STREET, SIR LOWRY ROAD, PIROW STREET OVER PIROW BRIDGE TO CAPE TOWN STATION DECK. RETURN VIA THE SAME ROUTE. MAMRE - CAPE TOWN (VIA MELKBOSSTRAND) FROM MAMRE VIA MAMRE LOCAL ROAD AND DARLING ROAD TO ITS INTERSECTION WITH CAPE TOWN/DARLING ROAD, ALONG MELKBOSSTRAND/DARLING ROAD TO MELKBOSSTRAND, THEN ALONG THE COAST ROAD TO BLOUBERGSTRAND, THEN VIA KILLARNEY, MILNERTON AND BROOKLYN ONTO VOORTREKKER ROAD AT MAITLAND, CONTINUING ALONG VOORTREKKER ROAD, ALBERT ROAD, NEWMARKET STREET, RUSSEL STREET, SIR LOWRY ROAD, PIROW STREET OVER PIROW BRIDGE TO TERMINAL POINT ON THE CAPE TOWN STATION DECK. RETURN VIA THE SAME ROUTE. MAMRE - CAPE TOWN (VIA DASSENBERG, CHATSWORTH AND ADDERLEY ROAD) FROM MAMRE VIA SAXONWORLD, CHATSWORTH AND DASSENBERG ONTO NATIONAL ROAD, THEN VIA PHILADELPHIA, ADDERLEY ROAD, DURBANVILLE, BELLVILLE, VOORTREKKER ROAD, ALBERT ROAD, NEWMARKET STREET, RUSSEL STREET, SIR LOWRY ROAD, PIROW STREET OVER PIROW BRIDGE TO TERMINAL POINT ON THE CAPE TOWN STATION DECK. RETURN VIA THE SAME ROUTE. DARLING - MAMRE - CAPE TOWN (VIA PAARDEN EILAND) FROM TERMINAL POINT AT THE ENTRANCE TO THE TOWNSHIP AT DARLING, THROUGH MAMRE ALONG DARLING ROAD TO ITS JUNCTION WITH THE MALMESBURY/CAPE TOWN NATIONAL ROAD, THEN VIA POTSDAM, KILLARNEY, MILNERTON, KOEBERG ROAD, WYATT STREET (PAARDEN EILAND) SECTION STREET, MARINE DRIVE, TABLE BAY BOULEVARD (WOODSTOCK), LOWER CHURCH STREET, NEW MARKET STREET, RUSSEL STREET, SIR LOWRY ROAD, PIROW STREET, PIROW BRIDGE TO TERMINAL POINT ON CAPE TOWN STATION DECK. RETURN VIA THE SAME ROUTE. NYANGA/GUGULETU TO CALTEX REFINERY/POTSDAM FROM NYANGA TERMINUS VIA GUGULETU AND ROADS NY6 AND NY1 TO KLIPFONTEIN ROAD THEN VIA: (A) VANGUARD DRIVE (AND LANGA) AND GUNNERS CIRCLE; AND/OR (B) NYANGA WEST ROAD, BOUNDARY ROAD, VANGUARD DRIVE, MALMESBURY NATIONAL ROAD TO CALTEX (AFRICA) LIMITED REFINERY AND POTSDAM AND RETURN VIA THE SAME ROUTE. MFULENI TO KUILS RIVER STATION VIA BLACKHEATH STATION: ROUTE A:- FROM MFULENI TOWNSHIP VIA UNNAMED ACCESS ROAD. FROM TOWNSHIP, UNNAMED ROAD, UNNAMED ROAD, UNNAMED ROAD, UNNAMED ROAD, UNNAMED ROAD, UNNAMED ROAD, MAIN ROAD, CAMPAGNE STREET, FABRIEK STREET, UNNAMED ROAD,

SAMMY ROAD, STATION ROAD. RETURN VIA THE SAME ROUTE. ROUTE B - MFULENI TO KUILS RIVER STATION VIA NOOIENSFONTEIN ROAD - FROM MFULENI TOWNSHIPS VIA UNNAMED ROAD. FROM TOWNSHIPS, UNNAMED ROAD, NOOIENSFONTEIN ROAD, RAILWAY BRIDGE, DE KUILERN STREET, MURRAY STREET, UNNAMED ROAD, SAMMY ROAD, STATION ROAD. RETURN VIA THE SAME ROUTE. ROUTE C: - MFULENI - NYANGA AND GUGULETU - FROM MFULENI VIA UNNAMED ROAD, THEN ALONG OLD STRAND - CAPE TOWN ROAD TO ITS JUNCTION WITH NATIONAL ROAD N2 AT SWARTKLIP JUNCTION. THEN VIA NATIONAL ROAD N2 AS FAR AS BORCHARDS QUARRY ROAD. THEN ALONG BORCHARDS QUARRY ROAD, NY108, OWEN DRIVE, MILLERS STREET, ZWELITSHA DRIVE, SITHANDATU AVENUE, TERMINUS STREET, NY78, NY1, NY109 TO TERMINUS AT HEIDEVELD STATION. RETURN JOURNEY VIA THE SAME ROUTE. ROUTE D - MFULENI - FAURE - FROM MFULENI VIA UNNAMED ROAD THEN ALONG OLD CAPE TOWN - STRAND ROAD AS FAR AS FAURE. RETURN VIA THE SAME ROUTE. KHAYELITSHA - SOMERSET WEST ****** FROM KHAYELITSHA BUS TERMINUS VIA KHAYELITSHA, LINK ROAD TO SITE C (SITE SERVICE CAMP), THROUGH SITE C TO SWARTKLIP ROAD, RIGHT ONTO KUILS RIVER FREEWAY, ONTO N2 TOWARDS SOMERSET WEST, LEFT R44, RIGHT MAIN ROAD, RIGHT CHURCH STREET TO SOMERSET WEST BUS TERMINUS. RETURN OVER THE REVERSE OF THE ABOUT ROUTE. ATLANTIS ****** A) ATLANTIS - SAXONSEA (INTERNAL) FROM C/O STARKE AND C. UYS VIA C UYS, KERRIA STREET, GARDENIA STREET, OVER CHAREL UYS STREET INTO GARDENIA STREET, GROSVENORE, PALMER, MEERMIN, REYGERSDAL, CHAREL UYS, SAMPSON RIGHT AROUND WESFLEUR, ANNA LANE VIA GROSVENOR TO SAXONSEA TERMINUS AND RETURN. B) ATLANTIS - CNR HEIN AND KLIPFONTEIN ROAD, CAPE TOWN METROPOLITAN AREA ** DEPART SAXONSEA TERMINUS, GROSVENOR, ANNA LANE, BRUTUS, CHAREL UYS, REYGERSDAL, MEERMIN, PALMER AVENUE, GROSVENOR INTO GARDENIA, KERRIA, CHAREL UYS, DASSENBERG DRIVE, WESTCOAST ROAD, BLAAUWBERG (VIA TABLE VIEW SHOPPING CENTRE), KOEBERG ROAD, (VIA KILLARNEY TERMINUS), MONTAGUE DRIVE, BOSMANDAM ROAD, N7, VANGUARD DRIVE, KLIPFONTEIN ROAD, HEINS ROAD, LANSDOWNE ROAD, OTTERY ROAD, LONEDOWN ROAD, STONELANDS ROADS, SURREN ROAD, HANOVER PARK TERMINUS AND RETURN. C) ATLANTIS (WESFLEUR) - MAMRE AND RETURN FROM A.D.E. VIA WILLIAM GOURLAY, CHARLES PIERS, NIEL HARE ROAD, JOHN VAN NIEKERK STREET, CHAREL UYS DRIVE, CHRISTOPHER STARKE, CHAREL UYS DRIVE, OLD MAMRE/DARLING ROAD, MAMRE MAIN ROAD, AROUND TRAFFIC CIRCLE, ENON ROAD, PARADISE ROAD, SILVERSTREAM ROAD, TO CNR. OLD MAMRE/DARLING ROAD AND RETURN. D) ATLANTIS (WESFLEUR) - MALMESBURY AND RETURN FROM A.D.E. VIA WILLIAM GOURLAY, CHARLES PIERS, NIEL HARE ROAD, JOHN VAN NIEKERK STREET, CHAREL UYS, JOHAN VAN NIEKERK STREET, CHRISTOPHER STARKE,

CHAREL UYS, MELKBOS STREET (ATLANTIS INDUSTRIA), KLEIN DASSENBERG DRIVE, N7TOWARDS KALBASKRAAL ROAD, ONTO KALBASKRAAL ROAD, N7, ABBOTSDALE ROAD, DISTA STREET, ACACIA STREET, JAKARANDA STREET, ACRELAAN, FRAISIA STREET, GARDENIA STREET, HIVICUS STREET, LEEUBEKKIE STREET, HANEKOM STREET, GARDENIA STREET. IRIS STREET, JAKARANDA STREET, ZAMIA STRAAT, MALMESBURY TERMINUS AND RETURN. TO AND FROM MITCHELLS PLAIN ********************** A) MITCHELLS PLAIN - NYANGA STATION FROM THE TERMINUS IN MITCHELLS PLAIN (TOWN CENTRE), EISLEBEN ROAD OR WELTEVREDEN ROAD, LANSDOWNE ROAD, DUINEFONTEIN ROAD, NYANGA STATION AND RETURN. B) MITCHELLS PLAIN - MANNENBERG TERMINUS MITCHELLS PLAIN TERMINUS (TOWN CENTRE), EISLEBEN ROAD OR WELTEVREDEN ROAD, LANSDOWNE ROAD, VYGEKRAAL STREET, MANENBERG TERMINUS AND RETURN. C) MITCHELLS PLAIN - BLUE WATERS HOLIDAY RESORT FROM TERMINUS IN MITCHELLS PLAIN (TOWN CENTRE), VIA SWARTKLIP ROAD TO THE MUNICIPAL OFFICE IN BLUE WATERS HOLIDAY RESORT AND RETURN. D) MITCHELLS PLAIN - SWARTKLIP INDUSTRIA FROM TERMINUS IN MITCHELLS PLAIN (TOWN CENTRE) VIA MORGENSTER TO THE TERMINUS AT SWARTKLIP INDUSTRIA AREA AND RETURN. E) MITCHELLS PLAIN - CROSSROADS ****************************** FROM TERMINUS IN MITCHELLS PLAIN (TOWN CENTRE) VIA EISLEBEN ROAD TO TERMINUS IN CROSSROADS AND RETURN. F) MITCHELLS PLAIN TERMINUS - MITCHELLS PLAIN RAILWAY STATION BETWEEN TERMINUS IN MITCHELLS PLAIN (TOWN CENTRE) AND THE RAILWAY STATION IN MITCHELLS PLAIN AND RETURN. G) MITCHELLS PLAIN INTERNAL ROUTE LENTEGEUR STATION BUS TERMINUS, LAVENDER ROAD, MERRYDALE ROAD, SNAPDRAGON ROAD, EISLEBEN ROAD, EROS WAY, MITCHELL AVENUE, MORGENSTER ROAD, WESTGATE MALL, MORGENSTER ROAD, DAGBREEK STREET, PARK ROAD, THE CEDARS, WELTEVREDEN, SPINE ROAD, CARAVELLE ROAD, MERRYDALE ROAD, SPINE ROAD, KATDORING STREET 6TH AVENUE 7TH AVENUE, TOWN CENTRE TERMINUS AND RETURN. H) STRANDFONTEIN - BUCK ROAD TERMINUS ***** FROM STRANDFONTEIN (SUBURB OF MITCHELLS PLAIN) VIA STRANDFONTEIN ROAD, FIFTH AVENUE TO BUCK ROAD TERMINUS AND RETURN. I) STRANDFONTEIN - HANOVER PARK TERMINUS FROM STRANDFONTEIN (SUBURB OF MITCHELLS PLAIN) VIA STRANDFONTEIN ROAD, WETTON CIRCLE, LANSDOWNE ROAD TO HANOVER PARK TERMINUS AND RETURN TO STRANDFONTEIN. J) STRANDFONTEIN - MUIZENBERG ****** FROM STRANDFONTEIN (SUBURB OF MITCHELLS PLAIN) VIA BADEN POWELL DRIVE,

ROYAL ROAD, BEACH ROAD TO ATLANTIC ROAD TERMINUS, MUIZENBERG AND RETURN VIA THE SAME ROUTE. K) MITCHELLS PLAIN - ATHLONE INDUSTRIA FROM MITCHELLS PLAIN (TOWN CENTRE) VIA WELTEVREDEN ROAD, LANSDOWNE ROAD, VANGUARD DRIVE, NEW TURFHALL ROAD, DAVID STREET, NOLL STREET, ANGELA STREET AND CLAUDE STREET TO ATHLONE INDUSTRIA AND RETURN VIA THE SAME ROUTE. THE FOLLOWING CONDITIONS ARE IMPOSED ON THIS OPERATING LICENCE IN RESPECT OF SCHEDULED BUS SERVICES. THE OPERATING LICENCE IS ISSUED FOR A PERIOD OF FIVE YEARS OR UNTIL THE CURRENT INTERIM CONTRACT IS REPLACED BY A NEGOTIATED CONTRACT (ENTERED INTO BETWEEN THE CITY OF CAPE TOWN AND THE GOLDEN ARROW BUS SERVICES) AS CONTEMPLATED IN SECTION 41 OF THE NATIONAL LAND TRANSPORT ACT (ACT 5 OF 2009), WHICHEVER OCCURS FIRST. WHERE THE INTERIM CONTRACT BETWEEN THE PROVINCIAL GOVERNMENT AND THE OPERATING LICENCE HOLDER (INCLUDING ALL ADDENDUMS TO THIS CONTRACT) IS TERMINATED, THE OPERATING LICENCE WILL BE CANCELLED SUMMARILY. WHERE THE INTERIM CONTRACT IS AMENDED SO AS TO CHANGE THE AUTHORITY CONVEYED BY THE OPERATING LICENCE, OR TO EXTEND THE DURATION OF THE CONTRACT, THE PROVINCIAL REGULATORY ENTITY MUST AMEND THE OPERATING LICENCE ACCORDINGLY. THE SERVICE TO WHICH THE OPERATING LICENCE RELATES MUST BE PROVIDED IN ACCORDANCE WITH THE VEHICLE OPERATOR AGREEMENT ENTERED INTO BETWEEN THE PROVINCIAL GOVERNMENT AND THE OPERATING LICENCE HOLDER. CHARTER SERVICE ***** 1.FROM POINTS WITHIN A RADIUS OF 20 KM FROM THE OPERATOR'S PLACE OF BUSINESS AT CHRISTOPHER STARK ROAD, ATLANTIS TO PLACES SITUATED WITHIN AN AREA WITH A RADIUS OF 240 KILOMETRES AND RETURN. 2.FROM POINTS WITHIN A RADIUS OF 67 KM FROM THE OPERATOR'S PLACE OF BUSINESS AT 103 BOFORS CIRCLE, EPPING INDUSTRIA TO PLACES SITUATED WITHIN AN AREA WITH A RADIUS OF 240 KILOMETRES AND RETURN. 3.FROM POINTS WITHIN THE MAGISTERIAL DISTRICTS OF BELLVILLE, CAPE TOWN, SIMONSTOWN, WYNBERG, GOODWOOD, KUILS RIVER AND BRACKENFELL TO PLACES SITUATED WITHIN AN AREA WITH A RADIUS OF 240 KILOMETRES AND RETURN 4. FROM POINTS WITHIN A RADIUS OF 20KM FROM MAMRE TO PLACES SITUATED WITHIN AN AREA WITH A RADIUS OF 240 KILOMETRES AND RETURN. CONVEYANCE BY TENDER OR CONTRACT: CONVEYANCE UNDERTAKEN AS AND WHEN REQUIRED - THE CONVEYANCE BY CONTRACT OR AGREEMENT WITH ANY INDUSTRIAL OR COMMERCIAL CONCERN ON THE FOLLOWING ROUTES: (A) WITHIN THE MAGISTERIAL DISTRICT OF THE CAPE, BELLVILLE, WYNBERG, GOODWOOD, KUILS RIVER AND SIMONSTOWN OF THE EMPLOYEES IN THE EMPLOY OF SUCH CONCERN BETWEEN RESIDENTIAL AREA AND PLACE OF EMPLOYMENT WITHIN THE MAGISTERIAL DISTRICTS OF THE CAPE, BELLVILLE, WYNBERG, GOODWOOD, KUILS RIVER AND SIMONSTOWN ALONG ANY EXISTING BUS ROUTE OPERATED BY THE HOLDER OR ALONG ANY COMBINATION OF SUCH ROUTES WITH A DEVIATION FROM OR TO POINTS SITUATED ON EXISTING BUS ROUTES TO OR FROM POINTS SITUATED WITHIN A

RADIUS

OF 3 KM FROM SUCH ROUTES AND RETURN. TIMETABLE: AS AND WHEN REQUIRED. SCALE OF CHARGES: AS CONTRACTED (B) PERSONS ATTENDING SOCIAL FUNCTIONS OR OTHER PLACES OF AMUSEMENT OR SIGHTSEEING TOURS TO PLACES OF INTEREST OR ATTENDING PICNICS AND SPORTS. FROM ANY PLACE SITUATED NOT MORE THAN 2KM FROM ANY OTHER PLACE SITUATED NOT MORE THAN 2 KM FROM AN EXISTING AUTHORISED ROUTE OF THE HOLDER. (C) PERSONS ATTENDING HOSPITALS OR CLINICS FOR THE PURPOSE OF RECEIVING MEDICAL TREATMENT OR UNDERGOING MEDICAL EXAMINATIONS FROM ANY PLACE SITUATED NOT MORE THAN 2 KM FROM ANY EXISTING AUTHORISED ROUTE OR THE HOLDER TO HOSPITALS OR CLINICS SITUATED NOT MORE THAN 2KM FROM AN EXISTING AUTHORISED ROUTE OF THE HOLDER AND RETURN. GENERIC CONDITIONS IMPOSED ON THIS OPERATING LICENCE IN TERMS OF SECTION 57(5) OF THE NLTA 5/2009: A).THAT THE SERVICE AUTHORIZED BY THE OPERATING LICENCE IS PROVIDED WITH Α VEHICLE THAT IS AT ALL TIMES COMPLIANT WITH THE CONDITIONS OF THE NATIONAL. ROAD TRAFFIC ACT (93 OF 1996) AND THE NATIONAL LAND TRANSPORT ACT (ACT 5 OF 2009). B).THAT THE SERVICE AUTHORIZED BY THE OPERATING LICENCES IS AT ALL TIMES PROVIDED IN A MANNER THAT IS SAFE FOR PASSENGERS AND THAT PASSENGERS ARE AΤ ALL TIMES TREATED WITH RESPECT AND DIGNITY. C). THAT THE OPERATING LICENCE ONLY BE USED IN RESPECT OF THE VEHICLE SPECIFIED THEREIN. D).THE OPERATOR MUST ENSURE THAT THE DRIVER OF THE VEHICLE SPECIFIED IN THE OPERATING LICENCE IS PROPERLY LICENCED AND HOLD THE REQUIRED PROFESSIONAL DRIVING PERMIT (PRDP). E).THAT THE OPERATOR AND HIS OR HER AUTHORISED EMPLOYEES ALWAYS MAINTAIN GOOD RELATIONS WITH THE GOVERNMENT DEPARTMENTS. F). THE OPERATOR OR HIS OR HER AUTHORISED EMPLOYEES MAY NOT THREATEN OR INTIMIDATE ANY PERSON OR FELLOW OPERATORS. G).WHERE THE OPERATOR OR HIS OR HER AUTHORISED EMPLOYEES IS INVOLVED IN VIOLENT CONFRONTATIONS, THE OPERATING LICENCE WILL BE SUMMARILY CANCELLED USING THE PROVISIONS OF SECTION 79 OF THE NLTA. H).THE OPERATOR AND HIS OR HER AUTHORISED EMPLOYEES MAY NOT DISRUPT ANY GOVERNMENT MEETINGS. I). THE VEHICLE SPECIFIED IN THIS OPERATING LICENCE IS REGISTERED IN THE NAME OF THE OPERATING LICENCE HOLDER J).A DUPLICATE ORIGINAL OPERATING LICENCE MARKED "FOR THE FILE" HAS BEEN ISSUED FOR THE SAME VEHICLE. THE SERIAL NUMBER OF THIS FACE VALUE DOCUMENT IS 3440602. THIS DUPLICATE DOCUMENT MUST BE KEPT IN A SAFE PLACE BY THE OPERATOR (NOT IN THE VEHICLE) AND CANNOT BE USED TO PROVIDE ANY FORM OF PUBLIC TRANSPORT SERVICE. K.WHERE THE ORIGINAL OPERATING LICENCE "MARKED FOR THE VEHICLE" IS LOST OR DAMAGED, THE HOLDER MUST IMMEDIATELY APPLY FOR A DUPLICATE OPERATING LICENCE. THE DUPLICATE ORIGINAL OPERATING LICENCE MARKED "FOR THE FILE" MAY HOWEVER BE USED BY THE OPERATOR DURING COURT CASES TO SHOW THAT THE VEHICLE IS LINKED TO A VALID OPERATING LICENCE.

L).WHERE THE DUPLICATE ORIGINAL OPERATING LICENCE MARKED "FOR THE FILE" ΤS USED TO PROVIDE A PUBLIC TRANSPORT SERVICE WITH A VEHICLE NOT SPECIFIED THEREIN (DIFFERENT REGISTRATION, CHASSIS OR ENGINE NUMBER), THE OPERATING LICENCE WILL BE SUMMARILY WITHDRAWN USING THE PROVISIONS OF SECTION 79 OF THE NATIONAL LAND TRANSPORT ACT (ACT NO.5 OF 2009). IN SUCH CASES, THE OPERATOR WILL HAVE TO SURRENDER BOTH ORIGINAL OPERATING LICENCES AS WELL AS DISTINGUISHING MARKS RELATING TO THE SERVICE. OP.8246963. (2) G.A.B.S. (PTY) LTD ID NO 920123407. (3) DISTRICT: GANYESA. POSTAL ADDRESS: P.O. BOX 1795, CAPE TOWN, 8000. (4) NEW APPLICATION. (5) 1 X 91 PASSENGERS. (6) THE CONVEYANCE OF OTHER. (7) AUTHORITY: BUS ROUTES: ******** PASSENGERS AND THEIR PERSONAL EFFECTS, LUGGAGE AND PARCELS WITHIN THE MAGISTERIAL DISTRICTS OF THE CAPE, WYNBERG, BELLVILLE, SIMONSTOWN, GOODWOOD AND KUILSRIVER AND PASSENGERS AND THEIR PERSONAL EFFECTS, LUGGAGE AND PARCELS OVER THE FOLLOWING ROUTES CITY - BLOUBERG - MELKBOSSTRAND - FROM RIEBEECK STREET, ADDERLEY STREET, HEERENGRACHT, HERTZOG BOULEVARD, PIROW STREET, NATIONAL ROAD, MARINE DRIVE, PAARDEN ISLAND ROAD, CARLISLE STREET, NEPTUNE STREET, SERVICE ROAD, SECTION STREET, KOEBERG ROAD TO KILLARNEY, THEN BLOUBERG MAIN ROAD, OTTO DU PLESSIS DRIVE, SIR DAVID BAIRD DRIVE, BLOUBERG, THEN ALONG SIR BAIRD DRIVE, OTTO DU PLESSIS DRIVE, 11TH AVENUE (MELKBOSSTRAND), MOSTERT STREET, TO TERMINUS ΙN 6TH AVENUE: RETURNING VIA 6TH AVENUE, OTTO DU PLESSIS DRIVE, THEN SAME ROUTE AS FAR AS HEERENGRACHT, HANS STRIJDOM AVENUE, LONG STREET TO RIEBEECK STREET. SCOTTSDENE (KRAAIFONTEIN) - HOCROFT FARM - DURBANVILLE FROM SCOTTSDENE (KRAAIFONTEIN) ALONG THE OLD PAARL ROAD LEFT INTO AND ALONG THE FISANTEKRAAL - AGTER PAARL ROAD THEN LEFT INTO AND ALONG THE MALMESBURY - DURBANVILLE ROAD TO A TERMINAL POINT IN DURBANVILLE. RETURN VIA THE SAME ROUTE. BELLVILLE STATION - KRAAIFONTEIN - SCOTTSDENE AND DE NOVO FROM BLANCKENBERG STREET AND/OR CHARL MALAN STREET ALONG RAILWAY STREET, WILSHAMER STREET, CHARL MALAN STREET, DURBAN STREET, VOORTREKKER ROAD, OLD PAARL ROAD, AS FAR AS DE NOVO - RETURNING VIA OLD PAARL ROAD, VOORTREKKER ROAD, DURBAN STREET, RAILWAY STREET, BLANCKENBERG STREET AND WILSHAMMER STREET TO CHARL MALAN STREET. BELLVILLE STATION - BLACKHEATH - LAYMORE FARM FROM BELLVILLE STATION, VIA SOUTH STREET, BLANCKENBERG STREET, WILSHAMMER STREET, CHARL MALAN STREET, VOORTREKKER ROAD, STRAND ROAD, STATION ROAD TO KUILS RIVER STATION, RETURNING TO STRAND ROAD AND CONTINUING AS FAR AS: A. JUNCTION OF WIMBLEDON ROAD, THEN ALONG WIMBLEDON ROAD TO B.M.C. MOTOR COMPANY WORKS, RETURNING VIA SAME ROUTE TO BELLVILLE STATION. B. LAYMORE FARM, RETURNING VIA SAME ROUTE TO BELLVILLE STATION. EERSTE RIVER - KLEINVLEI ******************* FROM EERSTE RIVER STATION VIA THE STRAND ROAD THEN ALONG KLEINVLEI STREET AND KEEROM STREET TO A POINT AT THE END OF THE EXISTING KEEROM STREET NEAR ITS INTERSECTION WITH PROTEA AVENUE. RETURN VIA THE SAME ROUTE TO EERSTE RIVER STATION. MOWBRAY - CALTEX REFINERY - POTSDAM ***** FROM MOWBRAY VIA DURBAN ROAD, KLIPFONTEIN ROAD, ATHLONE, KLIPFONTEIN ROAD, VANGUARD DRIVE, GUNNERS CIRCLE, VANGUARD DRIVE AND BOUNDARY ROAD AND MALMESBURY NATIONAL ROAD (N7), TO CALTEX (AFRICA) LIMITED REFINERY AND POTSDAM. KILLARNEY - NUCLEAR POWER STATION AT DUINEFONTEIN FROM THE CAMBRIDGE HOTEL, MILNERTON VIA KOEBERG ROAD TO KILLARNEY THEN VIA BLOUBERG MAIN ROAD, OTTO DU PLESSIS DRIVE, SIR DAVID BAIRD DRIVE, BLOUBERG THEN ALONG SIR DAVID BAIRD DRIVE, OTTO DU PLESSIS DRIVE, 11TH AVENUE (MELKBOSSTRAND) MOSTERT STREET AS FAR AS MELKBOSSTRAND TERMINUS IN 6TH AVENUE THEN ALONG THE DUINEFONTEIN ROAD AS FAR AS THE NUCLEAR POWER STATION AT DUINEFONTEIN. RETURN VIA THE SAME ROUTE. HANOVER PARK - FIRGROVE (DIRECT) ************************ FROM FIRGROVE STATION ROAD, INTO VOORTREKKER ROAD PASS FAURE STATION, LEFT INTO THE STELLENBOSCH NATIONAL ROAD, RIGHT INTO OLD STRAND ROAD, LEFT INTO THE KUILS RIVER NATIONAL ROAD, RIGHT INTO THE SWARTKLIP ROAD, OVER THE RAILWAY CROSSING TO CROSSROADS AT PHILIPPI. ALONG LANSDOWNE ROAD INTO HANOVER PARK AVENUE, SURRAN ROAD, STONELANDS ROAD, LONSTON ROAD, TO A TERMINAL POINT IN LANSPORT ROAD, HANOVER PARK TERMINUS. RETURN VIA THE SAME ROUTE. FIRGROVE - HANOVER PARK (VIA COAST ROAD) ************************************* FROM FIRGROVE STATION VIA OLD STRAND ROAD LEFT INTO AND ALONG STELLENBOSCH ROAD OVER NATIONAL ROAD (N2) BRIDGE INTO THE COASTAL ROAD (BADEN POWELL DRIVE) RIGHT INTO AND ALONG SWARTKLIP ROAD LEFT INTO LANSDOWNE ROAD RIGHT INTO HEIN ROAD LEFT INTO LANSDOWNE ROAD AS FAR AS HANOVER PARK TERMINUS. RETURN VIA THE SAME ROUTE. DASSENBERG - KILLARNEY FROM DASSENBERG - SIDING AND CHATSWORTH ALONG THE LOCAL ROAD TO ITS INTERSECTION WITH CAPE TOWN/MALMESBURY NATIONAL ROAD (N7) ALONG THE NATIONAL ROAD TO ITS INTERSECTION WITHIN THE ROAD LEADING TO POTSDAM. THROUGH POTSDAM TO AN INTERCHANGE POINT AT KILLARNEY. RETURN VIA SAME ROUTE .

KILLARNEY - HANOVER PARK

****** FROM KILLARNEY VIA KOEBERG ROAD, PLATTERKLOOF ROAD, MALMESBURY NATIONAL ROAD (N7), VANGUARD DRIVE, HEIN ROAD AND LANSDOWNE ROAD TO HANOVER PARK TERMINUS. RETURN VIA SAME ROUTE. DASSENBERG SIDING - CAPE TOWN VIA NATIONAL ROAD FROM DASSENBERG SIDING VIA CHATSWORTH AND GROENRIVIER ONTO AND ALONG THE NATIONAL ROAD (N7), KOEBERG ROAD, VOORTREKKER ROAD, ALBERT ROAD, RUSSEL STREET, SIR LOWRY ROAD, PIROW STREET OVER PIROW BRIDGE TO TERMINAL POINT ON THE CAPE TOWN GOLDEN ACRE. RETURN VIA THE SAME ROUTE, SUBJECT TO THE CONDITION THAT ON THE FORWARD JOURNEY TO CAPE TOWN NO PASSENGERS BE PICKED UP ALONG THE NATIONAL ROAD (N7) AND ON THE RETURN JOURNEY FROM CAPE TOWN NO PASSENGERS BE SET DOWN ALONG THE NATIONAL ROAD (N7). MALMESBURY ROUTE DESCRIPTION: ************************ A) MALMESBURY VIA ABBOTSDALE/KILLARNEY - CAPE TOWN DEPART MALMESBURY TERMINUS IN ZAMIA STREET, LEFT JAKARANDA, LEFT UNKNOWN STREET, LEFT IRIS, RIGHT GARDENIA, RIGHT HANEKOM, LEFT LEEUBEKKIE, LEFT HIVICUS, RIGHT GARDENIA, LEFT FRAISIA, LEFT ACRELAAN, RIGHT JAKARANDA, RIGHT ACACIA, LEFT DISIA, RIGHT ABBOTSDALE ROAD, LEFT N7, RIGHT POTSDAM, KOEBERG ROAD, (VIA KILLARNEY) KOEBERG ROAD, RIGHT VOORTREKKER ROAD, RIGHT AROUND SALT RIVER TRAFFIC CIRCLE INTO ALBERT ROAD, NEWMARKET ROAD, STRAND STREET EXT., LEFT BUITEKANT STREET TO CAPE TOWN, GOLDEN ACRE. B) CAPE TOWN - MALOMESBURY VIA KILLARNEY/ABBOTSDALE DEPART FROM CAPE GOLDEN ACRE, TO BUITEKANT STREET RIGHT STRAND STREET EXT, NEWMARKET ROAD, ALBERT ROAD, INTO SALT RIVER TRAFFIC CIRCLE ARUND LEFT VOORTREKKER ROAD, LEFT KOEBERG ROAD (VIA KILLARNEY) KOEBERG ROAD, POTSDAM, LEFT N7 RIGHT ABBOTDALE ROAD, LEFT DISIA, RIGHT ACACIA, LEFT JAKARANDA, LEFT ACRELAAN RIGHT FRAISIA RIGHT GARDENIA LEFT HIVICUS, RIGHT LEEUBEKKIE RIGHT HANEKOM LEFT GARDENIA, LEFT IRIS, RIGHT UNKNOWN STREET, RIGHT JAKARANDA, RIGHT ZAMIA STREET, TO MALMESBURY TERM. C) CAPE TOWN - WESBANK (MALMESBURY) VIA KILLARNEY/ABBOTSDALE DEPART FROM CAPE TOWN TO BUITEKANT STREET RIGHT, RIGHT STRAND STREET EXT., NEWMARKET ROAD, ALBERT ROAD, INTO SALT RIVER TRAFFIC CIRCLE AROUND LEFT VOORTREKKER ROAD, LEFT KOEBERG (VIA KILLARNEY) KOEBERG ROAD, POTSDAM, LEFT N7 RIGHT ABBOTSDALE ROAD, LEFT DISIA, RIGHT ACACIA, LEFT JAKARANDA, LEFT ACRELAAN, RIGHT FRAISIA, RIGHT GARDENIA, LEFT HIVICUS, RIGHT LEEUBEKKIE, RIGHT HANEKOM, LEFT GARDENIA, LEFT IRIS, RIGHT UNKNOWN STREET, RIGHT JAKARANDA, RIGHT ZAMIA STREET, IN VIA MALMESBURY TERM VIA IRIS ROAD, ALPHA, RIGHT MYRTLE ROAD, RIGHT THEN WESTBANK PARKING AREA. D) WESBANK (MALMESBURY) - CAPE TOWN VIA ABBOTSDALE/KILLARNEY DEPART FROM WESBANK PARKING AREA, THEN LEFT MYRTLE ROAD, RIGHT ALPHA, TRIS ROAD VIA MALMESBURY TERMINUS IN ZAMIA STREET, LEFT JAKARANDA, LEFT UNKNOWN STREET, LEFT IRIS, RIGHT GARDENIA, RIGHT HANEKOM, LEFT LEEUBEKKIE, LEFT

HIVICUS, RIGHT GARDENIA, LEFT FRAISIA, LEFT ACRELAAN, RIGHT JAKARANDA, RIGHT ACACIA, LEFT DISIA, RIGHT ABBOTSDALE ROAD, LEFT N7, RIGHT POTSDAM, KOEBERG ROAD, (VIA KILLLARNEY) KOEBERG ROAD, RIGHT VOORTREKKER ROAD, RIGHT AROUND SALT RIVER TRAFFIC CIRCLE INTO ALBERT ROAD, NEWMARKET ROAD, STRAND STREET EXT., LEFT BUITEKANT STREET TO CAPE TOWN GOLDEN ACRE. E) MALMESBURY - A.D.E. VIA ABBOTSDALE/KALBASKRAAL/ATLANTIS IND DEPART MALMESBURY TERMINUS IN ZAMIA STREET, LEFT JAKARANDA, LEFT UNKNOWN STREET, LEFT IRIS, RIGHT GARDENIA, RIGHT HANEKOM, LEFT LEEUBEKKIE, LEFT HIVICUS, RIGHT GARDENIA, LEFT FRAISIA, LEFT ACRELAAN, RIGHT JAKARANDA, RIGHT ACACIA, LEFT DISIA, RIGHT ABBOTSDALE ROAD, LEFT N7, LEFT INTO KALBASKRAAL ROAD, THEN RETURN VIA KALBASKRAAL ROAD TOWARDS N7, THEN TURN LEFT ONTO N7, RIGHT KLEIN DASSENBERG DRIVE, RIGHT MELKBOS (ATLANTIS IND), LEFT CHRISTOPHER STARKE, THEN ACROSS CHAREL UYS INTO CHRISTOPHER STARKE, LEFT JOHN VAN NIEKERK, THEN OVER CHAREL UYS INTO JOHAN VAN NIEKERK, THEN RIGHT NEIL HARE, RIGHT CHARLES PIERS, RIGHT VIA WILLIAM GOURLAY TO A.D.E. F) A.D.E. MALMESBURY VIA ATLANTIS IND/KALBASKRAAL/ABBOTSDALE DEPART FROM A.D.E. TO GOURLAY WILLIAM VIA LEFT CHARLES PIERS, LEFT NEIL HARE, THEN LEFT JOHN VAN NIEKERK, INTO CHAREL UYS, THEN OVER JOHAN VAN NIEKERK, CHRISTOPHER STARKE, INTO CHAREL UYS, THEN CHRISTOPHER STARKE, RIGHT (ATLANTIS IND) MELKBOS LEFT KLEIN DASSENBERG DRIVE, LEFT N7 ONTO TURN RIGHT N7 RIGHT TOWARDS KALBASKRAAL ROAD, VIA THEN RETURN RIGHT ABBOTSDALE ROAD, LEFT DISIA, RIGHT ACACIA, LEFT JAKARANDA, LEFT ACRELAAN, RIGHT FRAISIA, RIGHT GARDENIA, LEFT HIVICUS, RIGHT LEEUBEKKIE RIGHT HANEKOM, LEFT GARDENIA, LEFT IRIS, RIGHT UNKNOWN STREET, JAKARANDA, RIGHT ZAMIA STREET, TO MALMESBURY TERM. G) MALMESBURY VIA ABBOTSDALE/KALBASKRAAL/KILLARNEY - CAPE TOWN DEPART MALMESBURY TERMINUS IN ZAMIA STREET, LEFT JAKARANDA, LEFT UNKNOWN STREET, LEFT IRIS, RIGHT GARDENIA, RIGHT HANEKOM, GARDENIA, RIGHT HANEKOM, LEFT LEEUBEKKIE, LEFT HIVICUS, RIGHT GARDENIA, LEFT FRAISIA, LEFT ACRELAAN, RIGHT JAKARANDA, RIGHT ACACIA, LEFT DISIA, RIGHT ABBOTSDALE ROAD, LEFT Ν7, RIGHT POTSDAM, KOEBERG ROAD, (VIA KILLARNEY) KOEBERG ROAD, RIGHT VOORTREKKER ROAD, RIGHT AROUND SALT RIVER TRAFFIC CIRCLE INTO ALBERT ROAD, NEWMARKET ROAD, STRAND STREET EXT., LEFT BUITEKANT STREET TO CAPE TOWN GOLDEN ACRE. H) CAPE TOWN - MALMESBURY VIA KILLARNEY / KALBASKRAAL / ABBOTSDALE DEPART FROM CAPE TOWN GOLDEN ACRE TO BUITEKANT STREET, RIGHT STRAND STREET, EXT NEWMARKET ROAD, ALBERT ROAD, INTO SALT RIVER TRAFFIC CIRCLE AROUND LEFT VOORTREKKER ROAD, LEFT KOEBERG ROAD, (VIA KILLARNEY) KOEBERG ROAD, POTSDAM LEFT N7 RIGHT ABBOTSDALE ROAD, LEFT DISIA LEFT JARKANDA, RIGHT ACRELAAN, RIGHT FRAISIA, RIGHT GARDENIA LEFT HIVICUS, RIGHT LEEUBEKKIE, RIGHT HANEKOM, LEFT GARDENIA, LEFT IRIS RIGHT UNKNOWN STREET, RIGHT JAKARANDA, RIGHT ZAMIA STREET, TO MALMESBURY TERM. I) MALMESBURY - PHILIDELHIA

DEPART MALMESBURY TERMINUS VIA MALMESBURY MAIN ROAD, LEFT OLD MAMRE / DARLING ROAD, LEFT PHILAPDELPHIA ROAD TO PHILADELPHIA TERMINUS. J) PHILADELPHIA - MALMESBURY ***** DEPART FROM RIGHT PHILAPDELPHIA ROAD TO PHILADELPHIA TERMINUS, RIGHT OLD MAMRE/DARLING ROAD, MALMESBURY TERMINUS VIA MALMESBURY MAIN ROAD. K) MALMESBURY - DASSENBERG VIA ABBOTSDALE/KALBASKRAAL DEPART MALMESBURY TERMINUS IN ZAMIA STREET, LEFT JAKARANDA, LEFT UNKNOWN STREET, LEFT IRIS, RIGHT GARDENIA, RIGHT HANEKOM, LEFT LEEUBEKKIE, LEFT HIVICUS, RIGHT GARDENIA, LEFT FRAISIA, LEFT ACRELAAN, RIGHT JAKARANDA, RIGHT ACACIA, LEFT DISIA, RIGHT ABBOTSDALE ROAD, RIGHT N7 LEFT DASSENBERG MAIN ROAD TO DASSENBERG TERMINUS L) DASSENBERG - MALMESBURY DEPART FROM DASSENBERG TERM TO DASSEBERG MAIN ROAD, RIGHT DARLING ROAD/OLD MAMRE INTO MALMESBURY ROAD, VIA MALMESBURY. M) MALMESBURY - DASSENBERG ****** DEPART MALMESBURY TERMINUS VIA MALMESBURY ROAD LEFT INTO OLD MAMRE/DARLING ROAD, LEFT DASSENBERG MAIN ROAD TO DASSENBERG TERMINUS. N) CHATSWORTH VIA DASSENBERG - MALMESBURY DEPART CHATSWORTH TERMINUS IN OUEENS ROAD, LEFT HUDSONSEN ROAD, RIGHT 1ST AVENUE, LEFT MALMESBURY ROAD, RIGHT LINKS, RIGHT MOUNTVIEW ROAD, RIGHT 2ND AVENUE, LEFT ABBOT STREET, RIGHT 5TH AVENUE INTO CHATSWORTH MAIN ROAD, LEFT DASSENBERG MAIN ROAD, LEFT N7, VIA MALMESBURY ROAD TO MALMESBURY TERMINUS. O) MALMESBURY - CHATSWORTH VIA DASSENBERG DEPART FROM MALMESBURY TERMINUS TO MALMESBURY ROAD VIA N7 RIGHT DASSENBERG MAIN ROAD, RIGHT CHARTWORTH MAIN ROAD, INTO 5TH AVENUE, LEFT ABBOT STREET. RIGHT 2ND AVENUE LEFT MOUNTVIEW ROAD LEFT LINKS, LEFT MALMESBURY ROAD, RIGHT 1ST AVENUE, LEFT HUDSONSEN ROAD, RIGHT QUEENS ROAD, IN CHATWORTH TERM. P) DARLING - MALMESBURY ******************* DEPART DARLING TERMINUS IN 17TH AVENUE, LEFT DURBAN ROAD, LEFT CALEDON, RIGHT CHURCH STREET, LEFT INTO OLD MAMRE/DARLING STREET, LEFT MALMESBURY ROAD TO TERMINUS. Q) MALMESBURY - DARLING DEPART FROM TERMINUS TO MALMESBURY RIGHT DARLING/OLD MAMRE INTO RIGHT CHURCH STREET LEFT CALEDON, RIGHT DURBAN ROAD, RIGHT 17TH AVENUE DARLING TERMINUS. MALMESBURY - CAPE TOWN ***************** NOT MORE THAN 15 RESIDENTS OF MALMESBURY AND KALBASKRAAL AND RESIDENTS OF

NOT MORE THAN IS RESIDENTS OF MALMESBURY AND KALBASKRAAL AND RESIDENTS OF MALMESBURY, ABBOTSDALE, KALBASKRAAL AND VAN SCHOORSDRIF - EMPLOYED OR AT SCHOOL IN CAPE TOWN AND VICINITY - BETWEEN WESBANK, MALMESBURY AND THE STATION DECK, CAPE TOWN VIA - THE SAME ROUTE. ABBOTSDALE - CAPE TOWN ******************* FROM MALMESBURY ALONG NATIONAL ROAD, AS FAR AS ROAD LEADING TO ABBOTSDALE, THEN THROUGH ABBOTSDALE AND KALBASKRAAL BACK INTO AND ALONG THE NATIONAL ROAD, TYGERVALLEY ROAD, KOEBERG ROAD, THROUGH MILNERTON AND BROOKLYN INTO MAITLAND THEN VIA VOORTREKKER ROAD, ALBERT ROAD, RUSSEL STREET, SIR LOWRY ROAD AND PIROW STREET, TO TERMINAL POINT ON THE CAPE TOWN STATION DECK. RETURNING VIA THE SAME ROUTE AS FAR AS THE TERMINAL POINT IN ABBOTSDALE, THEN BACK ONTO AND ALONG THE OLD CAPE TOWN/MALMESBURY ROAD INTO MALMESBURY. PHILADELPHIA - CAPE TOWN FROM MALMESBURY ALONG THE OLD MALMESBURY/CAPE TOWN ROAD AS FAR AS THE ROAD LEADING INTO ABBOTSDALE - RETURNING TO MALMESBURY VIA THE SAME ROUTE AND THEN VIA NATIONAL ROAD, THROUGH PHILADELPHIA TO VAN SCHOORSDRIFT, THEN VTA STEELWATER AND KALKFONTEIN, BACK ONTO AND ALONG THE NATIONAL ROAD AND KOEBERG ROAD, THROUGH MILNERTON INTO MAITLAND, THEN VIA VOORTREKKER ROAD, ALBERT ROAD, RUSSEL STREET, SIR LOWRY ROAD AND PIROW STREET TO TERMINAL POINT ON THE CAPE TOWN STATION DECK. RETURNING VIA THE SAME ROUTE AS FAR AS THE TERMINAL POINT IN ABBOTSDALE THEN BACK ONTO AND ALONG THE NATIONAL ROAD INTO MALMESBURY. KALBASKRAAL - CAPE TOWN FROM MALMESBURY ALONG OLD MALMESBURY/CAPE TOWN ROAD INTO ABBOTSDALE THEN RETURNING TO AND ALONG SAME ROAD THROUGH KALBASKRAAL ONTO AND ALONG THE NATIONAL ROAD, TIGERVALLEY ROAD AND KOEBERG ROAD, THROUGH MILNERTON INTO MAITLAND THEN VIA VOORTREKKER ROAD, ALBERT ROAD, RUSSEL STREET, SIR LOWRY ROAD, PIROW STREET TO TERMINAL POINT ON THE CAPE TOWN STATION DECK. RETURNING VIA THE SAME ROUTE. MALMESBURY - CAPE TOWN (NATIONAL ROAD) FROM MALMESBURY ALONG NATIONAL ROAD AND KOEBERG ROAD, THROUGH MILNERTON INTO MAITLAND THEN VIA VOORTREKKER ROAD, ALBERT ROAD, RUSSEL STREET, SIR LOWRY ROAD, PIROW STREET TO TERMINAL POINT ON THE CAPE TOWN STATION DECK. RETURN VIA THE SAME ROUTE. MAMRE - CAPE TOWN (VIA PELLA) -***** FROM MAMRE VIA MAMRE LOCAL ROAD, DARLING ROAD AND MISSION ROAD TO PELLA, BACK ONTO AND ALONG THE DARLING ROAD AND CAPE TOWN/MALMESBURY NATIONAL ROAD, ALONG NATIONAL ROAD AND KOEBERG ROAD THROUGH POTSDAM, KILLARNEY, MILNERTON AND BROOKLYN ONTO VOORTREKKER ROAD, NEWMARKET STREET, RUSSEL STREET, SIR LOWRY ROAD, PIROW STREET, OVER PIROW BRIDGE TO TERMINAL POINT ON CAPE TOWN STATION DECK. RETURN VIA THE SAME ROUTE. MAMRE - CAPE TOWN VIA PELLA, PAARL/CAPE TOWN AND MALMESBURY/CAPE TOWN NATIONAL ROAD: ** FROM MAMRE VIA LOCAL ROAD, DARLING ROAD AND MISSION ROAD INTO PELLA, THEN VIA DARLING ROAD, MALMESBURY/CAPE TOWN NATIONAL ROAD, PAARL/CAPE TOWN NATIONAL ROAD, KOEBERG ROAD, VOORTREKKER ROAD, ALBERT ROAD, NEWMARKET STREET, RUSSEL STREET, SIR LOWRY ROAD, PIROW STREET OVER PIROW BRIDGE TO CAPE TOWN STATION DECK. RETURN VIA THE SAME ROUTE.

MAMRE - CAPE TOWN (VIA MELKBOSSTRAND)

FROM MAMRE VIA MAMRE LOCAL ROAD AND DARLING ROAD TO ITS INTERSECTION WITH CAPE TOWN/DARLING ROAD, ALONG MELKBOSSTRAND/DARLING ROAD TO MELKBOSSTRAND, THEN ALONG THE COAST ROAD TO BLOUBERGSTRAND, THEN VIA KILLARNEY, MILNERTON AND BROOKLYN ONTO VOORTREKKER ROAD AT MAITLAND, CONTINUING ALONG VOORTREKKER ROAD, ALBERT ROAD, NEWMARKET STREET, RUSSEL STREET, SIR LOWRY ROAD, PIROW STREET OVER PIROW BRIDGE TO TERMINAL POINT ON THE CAPE TOWN STATION DECK. RETURN VIA THE SAME ROUTE. MAMRE - CAPE TOWN (VIA DASSENBERG, CHATSWORTH AND ADDERLEY ROAD) FROM MAMRE VIA SAXONWORLD, CHATSWORTH AND DASSENBERG ONTO NATIONAL ROAD, THEN VIA PHILADELPHIA, ADDERLEY ROAD, DURBANVILLE, BELLVILLE, VOORTREKKER ROAD, ALBERT ROAD, NEWMARKET STREET, RUSSEL STREET, SIR LOWRY ROAD, PIROW STREET OVER PIROW BRIDGE TO TERMINAL POINT ON THE CAPE TOWN STATION DECK. RETURN VIA THE SAME ROUTE. DARLING - MAMRE - CAPE TOWN (VIA PAARDEN EILAND) FROM TERMINAL POINT AT THE ENTRANCE TO THE TOWNSHIP AT DARLING, THROUGH MAMRE ALONG DARLING ROAD TO ITS JUNCTION WITH THE MALMESBURY/CAPE TOWN NATIONAL ROAD, THEN VIA POTSDAM, KILLARNEY, MILNERTON, KOEBERG ROAD, WYATT STREET (PAARDEN EILAND) SECTION STREET, MARINE DRIVE, TABLE BAY BOULEVARD (WOODSTOCK), LOWER CHURCH STREET, NEW MARKET STREET, RUSSEL STREET, SIR LOWRY ROAD, PIROW STREET, PIROW BRIDGE TO TERMINAL POINT ON CAPE TOWN STATION DECK. RETURN VIA THE SAME ROUTE. NYANGA/GUGULETU TO CALTEX REFINERY/POTSDAM FROM NYANGA TERMINUS VIA GUGULETU AND ROADS NY6 AND NY1 TO KLIPFONTEIN ROAD THEN VIA: (A) VANGUARD DRIVE (AND LANGA) AND GUNNERS CIRCLE; AND/OR (B) NYANGA WEST ROAD, BOUNDARY ROAD, VANGUARD DRIVE, MALMESBURY NATIONAL ROAD TO CALTEX (AFRICA) LIMITED REFINERY AND POTSDAM AND RETURN VIA THE SAME ROUTE. MFULENI TO KUILS RIVER STATION VIA BLACKHEATH STATION: ROUTE A:- FROM MFULENI TOWNSHIP VIA UNNAMED ACCESS ROAD. FROM TOWNSHIP, UNNAMED ROAD, UNNAMED ROAD, UNNAMED ROAD, UNNAMED ROAD, UNNAMED ROAD, UNNAMED ROAD, MAIN ROAD, CAMPAGNE STREET, FABRIEK STREET, UNNAMED ROAD, SAMMY ROAD, STATION ROAD. RETURN VIA THE SAME ROUTE. ROUTE B - MFULENI TO KUILS RIVER STATION VIA NOOIENSFONTEIN ROAD - FROM MFULENI TOWNSHIPS VIA UNNAMED ROAD. FROM TOWNSHIPS, UNNAMED ROAD, NOOIENSFONTEIN ROAD, RAILWAY BRIDGE, DE KUILERN STREET, MURRAY STREET, UNNAMED ROAD, SAMMY ROAD, STATION ROAD. RETURN VIA THE SAME ROUTE. ROUTE C: - MFULENI - NYANGA AND GUGULETU - FROM MFULENI VIA UNNAMED ROAD, THEN ALONG OLD STRAND - CAPE TOWN ROAD TO ITS JUNCTION WITH NATIONAL ROAD N2 AT SWARTKLIP JUNCTION. THEN VIA NATIONAL ROAD N2 AS FAR AS BORCHARDS QUARRY ROAD. THEN ALONG BORCHARDS QUARRY ROAD, NY108, OWEN DRIVE, MILLERS STREET, ZWELITSHA DRIVE, SITHANDATU AVENUE, TERMINUS STREET, NY78, NY1, NY109 TO TERMINUS AT HEIDEVELD STATION. RETURN JOURNEY VIA THE SAME ROUTE. ROUTE D - MFULENI - FAURE - FROM MFULENI VIA UNNAMED ROAD THEN ALONG OLD CAPE TOWN - STRAND ROAD AS FAR AS FAURE. RETURN VIA THE SAME ROUTE. KHAYELITSHA - SOMERSET WEST FROM KHAYELITSHA BUS TERMINUS VIA KHAYELITSHA, LINK ROAD TO SITE C (SITE

SERVICE CAMP), THROUGH SITE C TO SWARTKLIP ROAD, RIGHT ONTO KUILS RIVER FREEWAY, ONTO N2 TOWARDS SOMERSET WEST, LEFT R44, RIGHT MAIN ROAD, RIGHT CHURCH STREET TO SOMERSET WEST BUS TERMINUS. RETURN OVER THE REVERSE OF THE ABOUT ROUTE. ATLANTIS ****** A) ATLANTIS - SAXONSEA (INTERNAL) FROM C/O STARKE AND C. UYS VIA C UYS, KERRIA STREET, GARDENIA STREET, OVER CHAREL UYS STREET INTO GARDENIA STREET, GROSVENORE, PALMER, MEERMIN, REYGERSDAL, CHAREL UYS, SAMPSON RIGHT AROUND WESFLEUR, ANNA LANE VIA GROSVENOR TO SAXONSEA TERMINUS AND RETURN. B) ATLANTIS - CNR HEIN AND KLIPFONTEIN ROAD, CAPE TOWN METROPOLITAN AREA ** DEPART SAXONSEA TERMINUS, GROSVENOR, ANNA LANE, BRUTUS, CHAREL UYS, REYGERSDAL, MEERMIN, PALMER AVENUE, GROSVENOR INTO GARDENIA, KERRIA, CHAREL UYS, DASSENBERG DRIVE, WESTCOAST ROAD, BLAAUWBERG (VIA TABLE VIEW SHOPPING CENTRE), KOEBERG ROAD, (VIA KILLARNEY TERMINUS), MONTAGUE DRIVE, BOSMANDAM ROAD, N7, VANGUARD DRIVE, KLIPFONTEIN ROAD, HEINS ROAD, LANSDOWNE ROAD, OTTERY ROAD, LONEDOWN ROAD, STONELANDS ROADS, SURREN ROAD, HANOVER PARK TERMINUS AND RETURN. C) ATLANTIS (WESFLEUR) - MAMRE AND RETURN ***** FROM A.D.E. VIA WILLIAM GOURLAY, CHARLES PIERS, NIEL HARE ROAD, JOHN VAN NIEKERK STREET, CHAREL UYS DRIVE, CHRISTOPHER STARKE, CHAREL UYS DRIVE, OLD MAMRE/DARLING ROAD, MAMRE MAIN ROAD, AROUND TRAFFIC CIRCLE, ENON ROAD, PARADISE ROAD, SILVERSTREAM ROAD, TO CNR. OLD MAMRE/DARLING ROAD AND RETURN. D) ATLANTIS (WESFLEUR) - MALMESBURY AND RETURN ***** FROM A.D.E. VIA WILLIAM GOURLAY, CHARLES PIERS, NIEL HARE ROAD, JOHN VAN NIEKERK STREET, CHAREL UYS, JOHAN VAN NIEKERK STREET, CHRISTOPHER STARKE, CHAREL UYS, MELKBOS STREET (ATLANTIS INDUSTRIA), KLEIN DASSENBERG DRIVE, Ν7 TOWARDS KALBASKRAAL ROAD, ONTO KALBASKRAAL ROAD, N7, ABBOTSDALE ROAD, DISIA STREET, ACACIA STREET, JAKARANDA STREET, ACRELAAN, FRAISIA STREET, GARDENIA STREET, HIVICUS STREET, LEEUBEKKIE STREET, HANEKOM STREET, GARDENIA STREET, IRIS STREET, JAKARANDA STREET, ZAMIA STRAAT, MALMESBURY TERMINUS AND RETURN. TO AND FROM MITCHELLS PLAIN ***** A) MITCHELLS PLAIN - NYANGA STATION FROM THE TERMINUS IN MITCHELLS PLAIN (TOWN CENTRE), EISLEBEN ROAD OR WELTEVREDEN ROAD, LANSDOWNE ROAD, DUINEFONTEIN ROAD, NYANGA STATION AND RETURN. B) MITCHELLS PLAIN - MANNENBERG TERMINUS

MITCHELLS PLAIN TERMINUS (TOWN CENTRE), EISLEBEN ROAD OR WELTEVREDEN ROAD, LANSDOWNE ROAD, VYGEKRAAL STREET, MANENBERG TERMINUS AND RETURN. C) MITCHELLS PLAIN - BLUE WATERS HOLIDAY RESORT FROM TERMINUS IN MITCHELLS PLAIN (TOWN CENTRE), VIA SWARTKLIP ROAD TO THE MUNICIPAL OFFICE IN BLUE WATERS HOLIDAY RESORT AND RETURN. D) MITCHELLS PLAIN - SWARTKLIP INDUSTRIA FROM TERMINUS IN MITCHELLS PLAIN (TOWN CENTRE) VIA MORGENSTER TO THE TERMINUS AT SWARTKLIP INDUSTRIA AREA AND RETURN. E) MITCHELLS PLAIN - CROSSROADS ***** FROM TERMINUS IN MITCHELLS PLAIN (TOWN CENTRE) VIA EISLEBEN ROAD TO TERMINUS IN CROSSROADS AND RETURN. F) MITCHELLS PLAIN TERMINUS - MITCHELLS PLAIN RAILWAY STATION BETWEEN TERMINUS IN MITCHELLS PLAIN (TOWN CENTRE) AND THE RAILWAY STATION IN MITCHELLS PLAIN AND RETURN. G) MITCHELLS PLAIN INTERNAL ROUTE LENTEGEUR STATION BUS TERMINUS, LAVENDER ROAD, MERRYDALE ROAD, SNAPDRAGON ROAD, EISLEBEN ROAD, EROS WAY, MITCHELL AVENUE, MORGENSTER ROAD, WESTGATE MALL, MORGENSTER ROAD, DAGBREEK STREET, PARK ROAD, THE CEDARS, WELTEVREDEN, SPINE ROAD, CARAVELLE ROAD, MERRYDALE ROAD, SPINE ROAD, KATDORING STREET 6TH AVENUE 7TH AVENUE, TOWN CENTRE TERMINUS AND RETURN. H) STRANDFONTEIN - BUCK ROAD TERMINUS FROM STRANDFONTEIN (SUBURB OF MITCHELLS PLAIN) VIA STRANDFONTEIN ROAD, FIFTH AVENUE TO BUCK ROAD TERMINUS AND RETURN. I) STRANDFONTEIN - HANOVER PARK TERMINUS FROM STRANDFONTEIN (SUBURB OF MITCHELLS PLAIN) VIA STRANDFONTEIN ROAD, WETTON CIRCLE, LANSDOWNE ROAD TO HANOVER PARK TERMINUS AND RETURN TO STRANDFONTEIN. J) STRANDFONTEIN - MUIZENBERG ***** FROM STRANDFONTEIN (SUBURB OF MITCHELLS PLAIN) VIA BADEN POWELL DRIVE, ROYAL ROAD, BEACH ROAD TO ATLANTIC ROAD TERMINUS, MUIZENBERG AND RETURN VIA THE SAME ROUTE. K) MITCHELLS PLAIN - ATHLONE INDUSTRIA FROM MITCHELLS PLAIN (TOWN CENTRE) VIA WELTEVREDEN ROAD, LANSDOWNE ROAD, VANGUARD DRIVE, NEW TURFHALL ROAD, DAVID STREET, NOLL STREET, ANGELA STREET AND CLAUDE STREET TO ATHLONE INDUSTRIA AND RETURN VIA THE SAME ROUTE. THE FOLLOWING CONDITIONS ARE IMPOSED ON THIS OPERATING LICENCE IN RESPECT OF SCHEDULED BUS SERVICES. THE OPERATING LICENCE IS ISSUED FOR A PERIOD OF FIVE YEARS OR UNTIL THE CURRENT INTERIM CONTRACT IS REPLACED BY A NEGOTIATED CONTRACT (ENTERED INTO BETWEEN THE CITY OF CAPE TOWN AND THE GOLDEN ARROW BUS SERVICES) AS CONTEMPLATED IN SECTION 41 OF THE NATIONAL LAND TRANSPORT ACT (ACT 5 OF 2009), WHICHEVER OCCURS FIRST. WHERE THE INTERIM CONTRACT BETWEEN THE PROVINCIAL GOVERNMENT AND THE OPERATING LICENCE HOLDER (INCLUDING ALL ADDENDUMS TO THIS CONTRACT) IS

TERMINATED, THE OPERATING LICENCE WILL BE CANCELLED SUMMARILY. WHERE THE INTERIM CONTRACT IS AMENDED SO AS TO CHANGE THE AUTHORITY CONVEYED BY THE OPERATING LICENCE, OR TO EXTEND THE DURATION OF THE CONTRACT, THE PROVINCIAL REGULATORY ENTITY MUST AMEND THE OPERATING LICENCE ACCORDINGLY. THE SERVICE TO WHICH THE OPERATING LICENCE RELATES MUST BE PROVIDED IN ACCORDANCE WITH THE VEHICLE OPERATOR AGREEMENT ENTERED INTO BETWEEN THE PROVINCIAL GOVERNMENT AND THE OPERATING LICENCE HOLDER. CHARTER SERVICE * * * * * * * * * * * * * 1.FROM POINTS WITHIN A RADIUS OF 20 KM FROM THE OPERATOR'S PLACE OF BUSINESS AT CHRISTOPHER STARK ROAD, ATLANTIS TO PLACES SITUATED WITHIN AN AREA WITH A RADIUS OF 240 KILOMETRES AND RETURN. 2.FROM POINTS WITHIN A RADIUS OF 67 KM FROM THE OPERATOR'S PLACE OF BUSINESS AT 103 BOFORS CIRCLE, EPPING INDUSTRIA TO PLACES SITUATED WITHIN AN AREA WITH A RADIUS OF 240 KILOMETRES AND RETURN. 3.FROM POINTS WITHIN THE MAGISTERIAL DISTRICTS OF BELLVILLE, CAPE TOWN, SIMONSTOWN, WYNBERG, GOODWOOD, KUILS RIVER AND BRACKENFELL TO PLACES SITUATED WITHIN AN AREA WITH A RADIUS OF 240 KILOMETRES AND RETURN 4. FROM POINTS WITHIN A RADIUS OF 20KM FROM MAMRE TO PLACES SITUATED WITHIN AN AREA WITH A RADIUS OF 240 KILOMETRES AND RETURN. CONVEYANCE BY TENDER OR CONTRACT: CONVEYANCE UNDERTAKEN AS AND WHEN REQUIRED - THE CONVEYANCE BY CONTRACT OR AGREEMENT WITH ANY INDUSTRIAL OR COMMERCIAL CONCERN ON THE FOLLOWING ROUTES: (A) WITHIN THE MAGISTERIAL DISTRICT OF THE CAPE, BELLVILLE, WYNBERG, GOODWOOD, KUILS RIVER AND SIMONSTOWN OF THE EMPLOYEES IN THE EMPLOY OF SUCH CONCERN BETWEEN RESIDENTIAL AREA AND PLACE OF EMPLOYMENT WITHIN THE MAGISTERIAL DISTRICTS OF THE CAPE, BELLVILLE, WYNBERG, GOODWOOD, KUILS RIVER AND SIMONSTOWN ALONG ANY EXISTING BUS ROUTE OPERATED BY THE HOLDER OR ALONG ANY COMBINATION OF SUCH ROUTES WITH A DEVIATION FROM OR TO POINTS SITUATED ON EXISTING BUS ROUTES TO OR FROM POINTS SITUATED WITHIN A RADIUS OF 3 KM FROM SUCH ROUTES AND RETURN. TIMETABLE: AS AND WHEN REQUIRED. SCALE OF CHARGES: AS CONTRACTED (B) PERSONS ATTENDING SOCIAL FUNCTIONS OR OTHER PLACES OF AMUSEMENT OR SIGHTSEEING TOURS TO PLACES OF INTEREST OR ATTENDING PICNICS AND SPORTS. FROM ANY PLACE SITUATED NOT MORE THAN 2KM FROM ANY OTHER PLACE SITUATED NOT MORE THAN 2 KM FROM AN EXISTING AUTHORISED ROUTE OF THE HOLDER. (C) PERSONS ATTENDING HOSPITALS OR CLINICS FOR THE PURPOSE OF RECEIVING MEDICAL TREATMENT OR UNDERGOING MEDICAL EXAMINATIONS FROM ANY PLACE SITUATED NOT MORE THAN 2 KM FROM ANY EXISTING AUTHORISED ROUTE OR THE HOLDER TO HOSPITALS OR CLINICS SITUATED NOT MORE THAN 2KM FROM AN EXISTING AUTHORISED ROUTE OF THE HOLDER AND RETURN. GENERIC CONDITIONS IMPOSED ON THIS OPERATING LICENCE IN TERMS OF SECTION 57(5) OF THE NLTA 5/2009: A).THAT THE SERVICE AUTHORIZED BY THE OPERATING LICENCE IS PROVIDED WITH Α

VEHICLE THAT IS AT ALL TIMES COMPLIANT WITH THE CONDITIONS OF THE NATTONAL. ROAD TRAFFIC ACT (93 OF 1996) AND THE NATIONAL LAND TRANSPORT ACT (ACT 5 OF 2009). B). THAT THE SERVICE AUTHORIZED BY THE OPERATING LICENCES IS AT ALL TIMES PROVIDED IN A MANNER THAT IS SAFE FOR PASSENGERS AND THAT PASSENGERS ARE ΑТ ALL TIMES TREATED WITH RESPECT AND DIGNITY. C).THAT THE OPERATING LICENCE ONLY BE USED IN RESPECT OF THE VEHICLE SPECIFIED THEREIN. D).THE OPERATOR MUST ENSURE THAT THE DRIVER OF THE VEHICLE SPECIFIED IN THE OPERATING LICENCE IS PROPERLY LICENCED AND HOLD THE REOUIRED PROFESSIONAL DRIVING PERMIT (PRDP). E). THAT THE OPERATOR AND HIS OR HER AUTHORISED EMPLOYEES ALWAYS MAINTAIN GOOD RELATIONS WITH THE GOVERNMENT DEPARTMENTS. F). THE OPERATOR OR HIS OR HER AUTHORISED EMPLOYEES MAY NOT THREATEN OR INTIMIDATE ANY PERSON OR FELLOW OPERATORS. G).WHERE THE OPERATOR OR HIS OR HER AUTHORISED EMPLOYEES IS INVOLVED IN VIOLENT CONFRONTATIONS, THE OPERATING LICENCE WILL BE SUMMARILY CANCELLED USING THE PROVISIONS OF SECTION 79 OF THE NLTA. H).THE OPERATOR AND HIS OR HER AUTHORISED EMPLOYEES MAY NOT DISRUPT ANY GOVERNMENT MEETINGS. I).THE VEHICLE SPECIFIED IN THIS OPERATING LICENCE IS REGISTERED IN THE NAME OF THE OPERATING LICENCE HOLDER J).A DUPLICATE ORIGINAL OPERATING LICENCE MARKED "FOR THE FILE" HAS BEEN ISSUED FOR THE SAME VEHICLE. THE SERIAL NUMBER OF THIS FACE VALUE DOCUMENT IS 3440602. THIS DUPLICATE DOCUMENT MUST BE KEPT IN A SAFE PLACE BY THE OPERATOR (NOT IN THE VEHICLE) AND CANNOT BE USED TO PROVIDE ANY FORM OF PUBLIC TRANSPORT SERVICE. K.WHERE THE ORIGINAL OPERATING LICENCE "MARKED FOR THE VEHICLE" IS LOST OR DAMAGED, THE HOLDER MUST IMMEDIATELY APPLY FOR A DUPLICATE OPERATING LICENCE. THE DUPLICATE ORIGINAL OPERATING LICENCE MARKED "FOR THE FILE" MAY HOWEVER BE USED BY THE OPERATOR DURING COURT CASES TO SHOW THAT THE VEHICLE IS LINKED TO A VALID OPERATING LICENCE. L).WHERE THE DUPLICATE ORIGINAL OPERATING LICENCE MARKED "FOR THE FILE" TS USED TO PROVIDE A PUBLIC TRANSPORT SERVICE WITH A VEHICLE NOT SPECIFIED THEREIN (DIFFERENT REGISTRATION, CHASSIS OR ENGINE NUMBER), THE OPERATING LICENCE WILL BE SUMMARILY WITHDRAWN USING THE PROVISIONS OF SECTION 79 OF THE NATIONAL LAND TRANSPORT ACT (ACT NO.5 OF 2009). IN SUCH CASES, THE OPERATOR WILL HAVE TO SURRENDER BOTH ORIGINAL OPERATING LICENCES AS WELL AS DISTINGUISHING MARKS RELATING TO THE SERVICE. OP.8246964. (2) G.A.B.S. (PTY) LTD ID NO 920123407. (3) DISTRICT: GANYESA. POSTAL ADDRESS: P.O. BOX 1795, CAPE TOWN, 8000. (4) NEW APPLICATION. (5) 1 X 91 PASSENGERS. (6) THE CONVEYANCE OF PERSONS ON A PARTICULAR BUS ROUTE. (7) AUTHORITY: BUS ROUTES: ******* PASSENGERS AND THEIR PERSONAL EFFECTS, LUGGAGE AND PARCELS WITHIN THE MAGISTERIAL DISTRICTS OF THE CAPE, WYNBERG, BELLVILLE, SIMONSTOWN, GOODWOOD AND KUILSRIVER AND PASSENGERS AND THEIR PERSONAL EFFECTS, LUGGAGE AND

PARCELS OVER THE FOLLOWING ROUTES CITY - BLOUBERG - MELKBOSSTRAND - FROM RIEBEECK STREET, ADDERLEY STREET, HEERENGRACHT, HERTZOG BOULEVARD, PIROW STREET, NATIONAL ROAD, MARINE DRIVE, PAARDEN ISLAND ROAD, CARLISLE STREET, NEPTUNE STREET, SERVICE ROAD, SECTION STREET, KOEBERG ROAD TO KILLARNEY, THEN BLOUBERG MAIN ROAD, OTTO DU PLESSIS DRIVE, SIR DAVID BAIRD DRIVE, BLOUBERG, THEN ALONG SIR BAIRD DRIVE, OTTO DU PLESSIS DRIVE, 11TH AVENUE (MELKBOSSTRAND), MOSTERT STREET, TO TERMINUS ΤN 6TH AVENUE: RETURNING VIA 6TH AVENUE, OTTO DU PLESSIS DRIVE, THEN SAME ROUTE AS FAR AS HEERENGRACHT, HANS STRIJDOM AVENUE, LONG STREET TO RIEBEECK STREET. SCOTTSDENE (KRAAIFONTEIN) - HOCROFT FARM - DURBANVILLE FROM SCOTTSDENE (KRAAIFONTEIN) ALONG THE OLD PAARL ROAD LEFT INTO AND ALONG THE FISANTEKRAAL - AGTER PAARL ROAD THEN LEFT INTO AND ALONG THE MALMESBURY - DURBANVILLE ROAD TO A TERMINAL POINT IN DURBANVILLE. RETURN VIA THE SAME ROUTE. BELLVILLE STATION - KRAAIFONTEIN - SCOTTSDENE AND DE NOVO FROM BLANCKENBERG STREET AND/OR CHARL MALAN STREET ALONG RAILWAY STREET, WILSHAMER STREET, CHARL MALAN STREET, DURBAN STREET, VOORTREKKER ROAD, OLD PAARL ROAD, AS FAR AS DE NOVO - RETURNING VIA OLD PAARL ROAD, VOORTREKKER ROAD, DURBAN STREET, RAILWAY STREET, BLANCKENBERG STREET AND WILSHAMMER STREET TO CHARL MALAN STREET. BELLVILLE STATION - BLACKHEATH - LAYMORE FARM FROM BELLVILLE STATION, VIA SOUTH STREET, BLANCKENBERG STREET, WILSHAMMER STREET, CHARL MALAN STREET, VOORTREKKER ROAD, STRAND ROAD, STATION ROAD ТO KUILS RIVER STATION, RETURNING TO STRAND ROAD AND CONTINUING AS FAR AS: A. JUNCTION OF WIMBLEDON ROAD, THEN ALONG WIMBLEDON ROAD TO B.M.C. MOTOR COMPANY WORKS, RETURNING VIA SAME ROUTE TO BELLVILLE STATION. B. LAYMORE FARM, RETURNING VIA SAME ROUTE TO BELLVILLE STATION. EERSTE RIVER - KLEINVLEI ****************** FROM EERSTE RIVER STATION VIA THE STRAND ROAD THEN ALONG KLEINVLEI STREET AND KEEROM STREET TO A POINT AT THE END OF THE EXISTING KEEROM STREET NEAR ITS INTERSECTION WITH PROTEA AVENUE. RETURN VIA THE SAME ROUTE TO EERSTE RIVER STATION. MOWBRAY - CALTEX REFINERY - POTSDAM ******************************* FROM MOWBRAY VIA DURBAN ROAD, KLIPFONTEIN ROAD, ATHLONE, KLIPFONTEIN ROAD. VANGUARD DRIVE, GUNNERS CIRCLE, VANGUARD DRIVE AND BOUNDARY ROAD AND MALMESBURY NATIONAL ROAD (N7), TO CALTEX (AFRICA) LIMITED REFINERY AND POTSDAM. KILLARNEY - NUCLEAR POWER STATION AT DUINEFONTEIN

FROM THE CAMBRIDGE HOTEL, MILNERTON VIA KOEBERG ROAD TO KILLARNEY THEN VIA BLOUBERG MAIN ROAD, OTTO DU PLESSIS DRIVE, SIR DAVID BAIRD DRIVE, BLOUBERG THEN ALONG SIR DAVID BAIRD DRIVE, OTTO DU PLESSIS DRIVE, 11TH AVENUE (MELKBOSSTRAND) MOSTERT STREET AS FAR AS MELKBOSSTRAND TERMINUS IN 6TH AVENUE THEN ALONG THE DUINEFONTEIN ROAD AS FAR AS THE NUCLEAR POWER STATION AT DUINEFONTEIN. RETURN VIA THE SAME ROUTE. HANOVER PARK - FIRGROVE (DIRECT) FROM FIRGROVE STATION ROAD, INTO VOORTREKKER ROAD PASS FAURE STATION, LEFT INTO THE STELLENBOSCH NATIONAL ROAD, RIGHT INTO OLD STRAND ROAD, LEFT INTO THE KUILS RIVER NATIONAL ROAD, RIGHT INTO THE SWARTKLIP ROAD, OVER THE RAILWAY CROSSING TO CROSSROADS AT PHILIPPI. ALONG LANSDOWNE ROAD INTO HANOVER PARK AVENUE, SURRAN ROAD, STONELANDS ROAD, LONSTON ROAD, TO A TERMINAL POINT IN LANSPORT ROAD, HANOVER PARK TERMINUS. RETURN VIA THE SAME ROUTE. FIRGROVE - HANOVER PARK (VIA COAST ROAD) ***** FROM FIRGROVE STATION VIA OLD STRAND ROAD LEFT INTO AND ALONG STELLENBOSCH ROAD OVER NATIONAL ROAD (N2) BRIDGE INTO THE COASTAL ROAD (BADEN POWELL DRIVE) RIGHT INTO AND ALONG SWARTKLIP ROAD LEFT INTO LANSDOWNE ROAD RIGHT INTO HEIN ROAD LEFT INTO LANSDOWNE ROAD AS FAR AS HANOVER PARK TERMINUS. RETURN VIA THE SAME ROUTE. DASSENBERG - KILLARNEY FROM DASSENBERG - SIDING AND CHATSWORTH ALONG THE LOCAL ROAD TO ITS INTERSECTION WITH CAPE TOWN/MALMESBURY NATIONAL ROAD (N7) ALONG THE NATIONAL ROAD TO ITS INTERSECTION WITHIN THE ROAD LEADING TO POTSDAM. THROUGH POTSDAM TO AN INTERCHANGE POINT AT KILLARNEY. RETURN VIA SAME ROUTE. KILLARNEY - HANOVER PARK ***** FROM KILLARNEY VIA KOEBERG ROAD, PLATTERKLOOF ROAD, MALMESBURY NATIONAL ROAD (N7), VANGUARD DRIVE, HEIN ROAD AND LANSDOWNE ROAD TO HANOVER PARK TERMINUS. RETURN VIA SAME ROUTE. DASSENBERG SIDING - CAPE TOWN VIA NATIONAL ROAD FROM DASSENBERG SIDING VIA CHATSWORTH AND GROENRIVIER ONTO AND ALONG THE NATIONAL ROAD (N7), KOEBERG ROAD, VOORTREKKER ROAD, ALBERT ROAD, RUSSEL STREET, SIR LOWRY ROAD, PIROW STREET OVER PIROW BRIDGE TO TERMINAL POINT ON THE CAPE TOWN GOLDEN ACRE. RETURN VIA THE SAME ROUTE, SUBJECT TO THE CONDITION THAT ON THE FORWARD JOURNEY TO CAPE TOWN NO PASSENGERS BE PICKED UP ALONG THE NATIONAL ROAD (N7) AND ON THE RETURN JOURNEY FROM CAPE TOWN NO PASSENGERS BE SET DOWN ALONG THE NATIONAL ROAD (N7). MALMESBURY ROUTE DESCRIPTION: A) MALMESBURY VIA ABBOTSDALE/KILLARNEY - CAPE TOWN

DEPART MALMESBURY TERMINUS IN ZAMIA STREET, LEFT JAKARANDA, LEFT UNKNOWN

STREET, LEFT IRIS, RIGHT GARDENIA, RIGHT HANEKOM, LEFT LEEUBEKKIE, LEFT HIVICUS, RIGHT GARDENIA, LEFT FRAISIA, LEFT ACRELAAN, RIGHT JAKARANDA, RIGHT ACACIA, LEFT DISIA, RIGHT ABBOTSDALE ROAD, LEFT N7, RIGHT POTSDAM, KOEBERG ROAD, (VIA KILLARNEY) KOEBERG ROAD, RIGHT VOORTREKKER ROAD, RIGHT AROUND SALT RIVER TRAFFIC CIRCLE INTO ALBERT ROAD, NEWMARKET ROAD, STRAND STREET EXT., LEFT BUITEKANT STREET TO CAPE TOWN, GOLDEN ACRE. B) CAPE TOWN - MALOMESBURY VIA KILLARNEY/ABBOTSDALE DEPART FROM CAPE GOLDEN ACRE, TO BUITEKANT STREET RIGHT STRAND STREET EXT. NEWMARKET ROAD, ALBERT ROAD, INTO SALT RIVER TRAFFIC CIRCLE ARUND LEFT VOORTREKKER ROAD, LEFT KOEBERG ROAD (VIA KILLARNEY) KOEBERG ROAD, POTSDAM, LEFT N7 RIGHT ABBOTDALE ROAD, LEFT DISIA, RIGHT ACACIA, LEFT JAKARANDA, LEFT ACRELAAN RIGHT FRAISIA RIGHT GARDENIA LEFT HIVICUS, RIGHT LEEUBEKKIE RIGHT HANEKOM LEFT GARDENIA, LEFT IRIS, RIGHT UNKNOWN STREET, RIGHT JAKARANDA, RIGHT ZAMIA STREET, TO MALMESBURY TERM. C) CAPE TOWN - WESBANK (MALMESBURY) VIA KILLARNEY/ABBOTSDALE DEPART FROM CAPE TOWN TO BUITEKANT STREET RIGHT, RIGHT STRAND STREET EXT., NEWMARKET ROAD, ALBERT ROAD, INTO SALT RIVER TRAFFIC CIRCLE AROUND LEFT VOORTREKKER ROAD, LEFT KOEBERG (VIA KILLARNEY) KOEBERG ROAD, POTSDAM, LEFT N7 RIGHT ABBOTSDALE ROAD, LEFT DISIA, RIGHT ACACIA, LEFT JAKARANDA, LEFT ACRELAAN, RIGHT FRAISIA, RIGHT GARDENIA, LEFT HIVICUS, RIGHT LEEUBEKKIE, RIGHT HANEKOM, LEFT GARDENIA, LEFT IRIS, RIGHT UNKNOWN STREET, RIGHT JAKARANDA, RIGHT ZAMIA STREET, IN VIA MALMESBURY TERM VIA IRIS ROAD, ALPHA, RIGHT MYRTLE ROAD, RIGHT THEN WESTBANK PARKING AREA. D) WESBANK (MALMESBURY) - CAPE TOWN VIA ABBOTSDALE/KILLARNEY DEPART FROM WESBANK PARKING AREA, THEN LEFT MYRTLE ROAD, RIGHT ALPHA, IRIS ROAD VIA MALMESBURY TERMINUS IN ZAMIA STREET, LEFT JAKARANDA, LEFT UNKNOWN STREET, LEFT IRIS, RIGHT GARDENIA, RIGHT HANEKOM, LEFT LEEUBEKKIE, LEFT HIVICUS, RIGHT GARDENIA, LEFT FRAISIA, LEFT ACRELAAN, RIGHT JAKARANDA, RIGHT ACACIA, LEFT DISIA, RIGHT ABBOTSDALE ROAD, LEFT N7, RIGHT POTSDAM, KOEBERG ROAD, (VIA KILLLARNEY) KOEBERG ROAD, RIGHT VOORTREKKER ROAD, RIGHT AROUND SALT RIVER TRAFFIC CIRCLE INTO ALBERT ROAD, NEWMARKET ROAD, STRAND STREET EXT., LEFT BUITEKANT STREET TO CAPE TOWN GOLDEN ACRE. E) MALMESBURY - A.D.E. VIA ABBOTSDALE/KALBASKRAAL/ATLANTIS IND DEPART MALMESBURY TERMINUS IN ZAMIA STREET, LEFT JAKARANDA, LEFT UNKNOWN STREET, LEFT IRIS, RIGHT GARDENIA, RIGHT HANEKOM, LEFT LEEUBEKKIE, LEFT HIVICUS, RIGHT GARDENIA, LEFT FRAISIA, LEFT ACRELAAN, RIGHT JAKARANDA, RIGHT ACACIA, LEFT DISIA, RIGHT ABBOTSDALE ROAD, LEFT N7, LEFT INTO KALBASKRAAL ROAD, THEN RETURN VIA KALBASKRAAL ROAD TOWARDS N7, THEN TURN LEFT ONTO N7, RIGHT KLEIN DASSENBERG DRIVE, RIGHT MELKBOS (ATLANTIS IND), LEFT CHRISTOPHER STARKE, THEN ACROSS CHAREL UYS INTO CHRISTOPHER STARKE, LEFT JOHN VAN NIEKERK, THEN OVER CHAREL UYS INTO JOHAN VAN NIEKERK, THEN RIGHT NEIL HARE, RIGHT CHARLES PIERS, RIGHT VIA WILLIAM GOURLAY TO A.D.E. F) A.D.E. MALMESBURY VIA ATLANTIS IND/KALBASKRAAL/ABBOTSDALE DEPART FROM A.D.E. TO GOURLAY WILLIAM VIA LEFT CHARLES PIERS, LEFT NEIL HARE, THEN LEFT JOHN VAN NIEKERK, INTO CHAREL UYS, THEN OVER JOHAN VAN

NIEKERK, CHRISTOPHER STARKE, INTO CHAREL UYS, THEN CHRISTOPHER STARKE, RIGHT (ATLANTIS IND) MELKBOS LEFT KLEIN DASSENBERG DRIVE, LEFT N7 ONTO TURN RIGHT N7 RIGHT TOWARDS KALBASKRAAL ROAD, VIA THEN RETURN RIGHT ABBOTSDALE ROAD, LEFT DISIA, RIGHT ACACIA, LEFT JAKARANDA, LEFT ACRELAAN, RIGHT FRAISIA, RIGHT GARDENIA, LEFT HIVICUS, RIGHT LEEUBEKKIE RIGHT HANEKOM, LEFT GARDENIA, LEFT IRIS, RIGHT UNKNOWN STREET, JAKARANDA, RIGHT ZAMIA STREET, TO MALMESBURY TERM. G) MALMESBURY VIA ABBOTSDALE/KALBASKRAAL/KILLARNEY - CAPE TOWN DEPART MALMESBURY TERMINUS IN ZAMIA STREET, LEFT JAKARANDA, LEFT UNKNOWN STREET, LEFT IRIS, RIGHT GARDENIA, RIGHT HANEKOM, GARDENIA, RIGHT HANEKOM, LEFT LEEUBEKKIE, LEFT HIVICUS, RIGHT GARDENIA, LEFT FRAISIA, LEFT ACRELAAN, RIGHT JAKARANDA, RIGHT ACACIA, LEFT DISIA, RIGHT ABBOTSDALE ROAD, LEFT Ν7. RIGHT POTSDAM, KOEBERG ROAD, (VIA KILLARNEY) KOEBERG ROAD, RIGHT VOORTREKKER ROAD, RIGHT AROUND SALT RIVER TRAFFIC CIRCLE INTO ALBERT ROAD, NEWMARKET ROAD, STRAND STREET EXT., LEFT BUITEKANT STREET TO CAPE TOWN GOLDEN ACRE. H) CAPE TOWN - MALMESBURY VIA KILLARNEY / KALBASKRAAL / ABBOTSDALE DEPART FROM CAPE TOWN GOLDEN ACRE TO BUITEKANT STREET, RIGHT STRAND STREET, EXT NEWMARKET ROAD, ALBERT ROAD, INTO SALT RIVER TRAFFIC CIRCLE AROUND LEFT VOORTREKKER ROAD, LEFT KOEBERG ROAD, (VIA KILLARNEY) KOEBERG ROAD, POTSDAM LEFT N7 RIGHT ABBOTSDALE ROAD, LEFT DISIA LEFT JARKANDA, RIGHT ACRELAAN, RIGHT FRAISIA, RIGHT GARDENIA LEFT HIVICUS, RIGHT LEEUBEKKIE, RIGHT HANEKOM, LEFT GARDENIA, LEFT IRIS RIGHT UNKNOWN STREET, RIGHT JAKARANDA, RIGHT ZAMIA STREET, TO MALMESBURY TERM. I) MALMESBURY - PHILIDELHIA ***** DEPART MALMESBURY TERMINUS VIA MALMESBURY MAIN ROAD, LEFT OLD MAMRE/DARLING ROAD, LEFT PHILAPDELPHIA ROAD TO PHILADELPHIA TERMINUS. J) PHILADELPHIA - MALMESBURY DEPART FROM RIGHT PHILAPDELPHIA ROAD TO PHILADELPHIA TERMINUS, RIGHT OLD MAMRE/DARLING ROAD, MALMESBURY TERMINUS VIA MALMESBURY MAIN ROAD. K) MALMESBURY - DASSENBERG VIA ABBOTSDALE/KALBASKRAAL DEPART MALMESBURY TERMINUS IN ZAMIA STREET, LEFT JAKARANDA, LEFT UNKNOWN STREET, LEFT IRIS, RIGHT GARDENIA, RIGHT HANEKOM, LEFT LEEUBEKKIE, LEFT HIVICUS, RIGHT GARDENIA, LEFT FRAISIA, LEFT ACRELAAN, RIGHT JAKARANDA, RIGHT ACACIA, LEFT DISIA, RIGHT ABBOTSDALE ROAD, RIGHT N7 LEFT DASSENBERG MAIN ROAD TO DASSENBERG TERMINUS L) DASSENBERG - MALMESBURY DEPART FROM DASSENBERG TERM TO DASSEBERG MAIN ROAD, RIGHT DARLING ROAD/OLD MAMRE INTO MALMESBURY ROAD, VIA MALMESBURY. M) MALMESBURY - DASSENBERG

DEPART MALMESBURY TERMINUS VIA MALMESBURY ROAD LEFT INTO OLD MAMRE/DARLING ROAD, LEFT DASSENBERG MAIN ROAD TO DASSENBERG TERMINUS. N) CHATSWORTH VIA DASSENBERG - MALMESBURY DEPART CHATSWORTH TERMINUS IN QUEENS ROAD, LEFT HUDSONSEN ROAD, RIGHT 1ST AVENUE, LEFT MALMESBURY ROAD, RIGHT LINKS, RIGHT MOUNTVIEW ROAD, RIGHT 2ND AVENUE, LEFT ABBOT STREET, RIGHT 5TH AVENUE INTO CHATSWORTH MAIN ROAD, LEFT DASSENBERG MAIN ROAD, LEFT N7, VIA MALMESBURY ROAD TO MALMESBURY TERMINUS. O) MALMESBURY - CHATSWORTH VIA DASSENBERG DEPART FROM MALMESBURY TERMINUS TO MALMESBURY ROAD VIA N7 RIGHT DASSENBERG MAIN ROAD, RIGHT CHARTWORTH MAIN ROAD, INTO 5TH AVENUE, LEFT ABBOT STREET, RIGHT 2ND AVENUE LEFT MOUNTVIEW ROAD LEFT LINKS, LEFT MALMESBURY ROAD, RIGHT 1ST AVENUE, LEFT HUDSONSEN ROAD, RIGHT QUEENS ROAD, IN CHATWORTH TERM. P) DARLING - MALMESBURY DEPART DARLING TERMINUS IN 17TH AVENUE, LEFT DURBAN ROAD, LEFT CALEDON, RIGHT CHURCH STREET, LEFT INTO OLD MAMRE/DARLING STREET, LEFT MALMESBURY ROAD TO TERMINUS. Q) MALMESBURY - DARLING ***** DEPART FROM TERMINUS TO MALMESBURY RIGHT DARLING/OLD MAMRE INTO RIGHT CHURCH STREET LEFT CALEDON, RIGHT DURBAN ROAD, RIGHT 17TH AVENUE DARLING TERMINUS. MALMESBURY - CAPE TOWN NOT MORE THAN 15 RESIDENTS OF MALMESBURY AND KALBASKRAAL AND RESIDENTS OF MALMESBURY, ABBOTSDALE, KALBASKRAAL AND VAN SCHOORSDRIF - EMPLOYED OR AT SCHOOL IN CAPE TOWN AND VICINITY - BETWEEN WESBANK, MALMESBURY AND THE STATION DECK, CAPE TOWN VIA - THE SAME ROUTE. ABBOTSDALE - CAPE TOWN ****** FROM MALMESBURY ALONG NATIONAL ROAD, AS FAR AS ROAD LEADING TO ABBOTSDALE, THEN THROUGH ABBOTSDALE AND KALBASKRAAL BACK INTO AND ALONG THE NATIONAL ROAD, TYGERVALLEY ROAD, KOEBERG ROAD, THROUGH MILNERTON AND BROOKLYN INTO MAITLAND THEN VIA VOORTREKKER ROAD, ALBERT ROAD, RUSSEL STREET, SIR LOWRY ROAD AND PIROW STREET, TO TERMINAL POINT ON THE CAPE TOWN STATION DECK. RETURNING VIA THE SAME ROUTE AS FAR AS THE TERMINAL POINT IN ABBOTSDALE, THEN BACK ONTO AND ALONG THE OLD CAPE TOWN/MALMESBURY ROAD INTO MALMESBURY. PHILADELPHIA - CAPE TOWN ****** FROM MALMESBURY ALONG THE OLD MALMESBURY/CAPE TOWN ROAD AS FAR AS THE ROAD LEADING INTO ABBOTSDALE - RETURNING TO MALMESBURY VIA THE SAME ROUTE AND THEN VIA NATIONAL ROAD, THROUGH PHILADELPHIA TO VAN SCHOORSDRIFT, THEN VIA STEELWATER AND KALKFONTEIN, BACK ONTO AND ALONG THE NATIONAL ROAD AND KOEBERG ROAD, THROUGH MILNERTON INTO MAITLAND, THEN VIA VOORTREKKER ROAD, ALBERT ROAD, RUSSEL STREET, SIR LOWRY ROAD AND PIROW STREET TO TERMINAL

POINT ON THE CAPE TOWN STATION DECK. RETURNING VIA THE SAME ROUTE AS FAR AS THE TERMINAL POINT IN ABBOTSDALE THEN BACK ONTO AND ALONG THE NATIONAL ROAD INTO MALMESBURY. KALBASKRAAL - CAPE TOWN ******************* FROM MALMESBURY ALONG OLD MALMESBURY/CAPE TOWN ROAD INTO ABBOTSDALE THEN RETURNING TO AND ALONG SAME ROAD THROUGH KALBASKRAAL ONTO AND ALONG THE NATIONAL ROAD, TIGERVALLEY ROAD AND KOEBERG ROAD, THROUGH MILNERTON INTO MAITLAND THEN VIA VOORTREKKER ROAD, ALBERT ROAD, RUSSEL STREET, SIR LOWRY ROAD, PIROW STREET TO TERMINAL POINT ON THE CAPE TOWN STATION DECK. RETURNING VIA THE SAME ROUTE. MALMESBURY - CAPE TOWN (NATIONAL ROAD) FROM MALMESBURY ALONG NATIONAL ROAD AND KOEBERG ROAD, THROUGH MILNERTON INTO MAITLAND THEN VIA VOORTREKKER ROAD, ALBERT ROAD, RUSSEL STREET, SIR LOWRY ROAD, PIROW STREET TO TERMINAL POINT ON THE CAPE TOWN STATION DECK. RETURN VIA THE SAME ROUTE. MAMRE - CAPE TOWN (VIA PELLA) -***** FROM MAMRE VIA MAMRE LOCAL ROAD, DARLING ROAD AND MISSION ROAD TO PELLA, BACK ONTO AND ALONG THE DARLING ROAD AND CAPE TOWN/MALMESBURY NATIONAL ROAD, ALONG NATIONAL ROAD AND KOEBERG ROAD THROUGH POTSDAM, KILLARNEY, MILNERTON AND BROOKLYN ONTO VOORTREKKER ROAD, NEWMARKET STREET, RUSSEL STREET, SIR LOWRY ROAD, PIROW STREET, OVER PIROW BRIDGE TO TERMINAL POINT ON CAPE TOWN STATION DECK. RETURN VIA THE SAME ROUTE. MAMRE - CAPE TOWN VIA PELLA, PAARL/CAPE TOWN AND MALMESBURY/CAPE TOWN NATIONAL ROAD: ** FROM MAMRE VIA LOCAL ROAD, DARLING ROAD AND MISSION ROAD INTO PELLA, THEN VIA DARLING ROAD, MALMESBURY/CAPE TOWN NATIONAL ROAD, PAARL/CAPE TOWN NATIONAL ROAD, KOEBERG ROAD, VOORTREKKER ROAD, ALBERT ROAD, NEWMARKET STREET, RUSSEL STREET, SIR LOWRY ROAD, PIROW STREET OVER PIROW BRIDGE TO CAPE TOWN STATION DECK. RETURN VIA THE SAME ROUTE. MAMRE - CAPE TOWN (VIA MELKBOSSTRAND) ********** FROM MAMRE VIA MAMRE LOCAL ROAD AND DARLING ROAD TO ITS INTERSECTION WITH CAPE TOWN/DARLING ROAD, ALONG MELKBOSSTRAND/DARLING ROAD TO MELKBOSSTRAND, THEN ALONG THE COAST ROAD TO BLOUBERGSTRAND, THEN VIA KILLARNEY, MILNERTON AND BROOKLYN ONTO VOORTREKKER ROAD AT MAITLAND, CONTINUING ALONG VOORTREKKER ROAD, ALBERT ROAD, NEWMARKET STREET, RUSSEL STREET, SIR LOWRY ROAD, PIROW STREET OVER PIROW BRIDGE TO TERMINAL POINT ON THE CAPE TOWN STATION DECK. RETURN VIA THE SAME ROUTE. MAMRE - CAPE TOWN (VIA DASSENBERG, CHATSWORTH AND ADDERLEY ROAD) FROM MAMRE VIA SAXONWORLD, CHATSWORTH AND DASSENBERG ONTO NATIONAL ROAD, THEN VIA PHILADELPHIA, ADDERLEY ROAD, DURBANVILLE, BELLVILLE, VOORTREKKER ROAD, ALBERT ROAD, NEWMARKET STREET, RUSSEL STREET, SIR LOWRY ROAD, PIROW STREET OVER PIROW BRIDGE TO TERMINAL POINT ON THE CAPE TOWN STATION DECK. RETURN VIA THE SAME ROUTE. DARLING - MAMRE - CAPE TOWN (VIA PAARDEN EILAND) FROM TERMINAL POINT AT THE ENTRANCE TO THE TOWNSHIP AT DARLING, THROUGH MAMRE ALONG DARLING ROAD TO ITS JUNCTION WITH THE MALMESBURY/CAPE TOWN

NATIONAL ROAD, THEN VIA POTSDAM, KILLARNEY, MILNERTON, KOEBERG ROAD, WYATT STREET (PAARDEN EILAND) SECTION STREET, MARINE DRIVE, TABLE BAY BOULEVARD (WOODSTOCK), LOWER CHURCH STREET, NEW MARKET STREET, RUSSEL STREET, SIR LOWRY ROAD, PIROW STREET, PIROW BRIDGE TO TERMINAL POINT ON CAPE TOWN STATION DECK. RETURN VIA THE SAME ROUTE. NYANGA/GUGULETU TO CALTEX REFINERY/POTSDAM FROM NYANGA TERMINUS VIA GUGULETU AND ROADS NY6 AND NY1 TO KLIPFONTEIN ROAD THEN VIA: (A) VANGUARD DRIVE (AND LANGA) AND GUNNERS CIRCLE; AND/OR (B) NYANGA WEST ROAD, BOUNDARY ROAD, VANGUARD DRIVE, MALMESBURY NATIONAL ROAD TO CALTEX (AFRICA) LIMITED REFINERY AND POTSDAM AND RETURN VIA THE SAME ROUTE. MFULENI TO KUILS RIVER STATION VIA BLACKHEATH STATION: ROUTE A:- FROM MFULENI TOWNSHIP VIA UNNAMED ACCESS ROAD. FROM TOWNSHIP, UNNAMED ROAD, UNNAMED ROAD, UNNAMED ROAD, UNNAMED ROAD, UNNAMED ROAD, UNNAMED ROAD, MAIN ROAD, CAMPAGNE STREET, FABRIEK STREET, UNNAMED ROAD, SAMMY ROAD, STATION ROAD. RETURN VIA THE SAME ROUTE. ROUTE B - MFULENI TO KUILS RIVER STATION VIA NOOIENSFONTEIN ROAD - FROM MFULENI TOWNSHIPS VIA UNNAMED ROAD. FROM TOWNSHIPS, UNNAMED ROAD, NOOIENSFONTEIN ROAD, RAILWAY BRIDGE, DE KUILERN STREET, MURRAY STREET, UNNAMED ROAD, SAMMY ROAD, STATION ROAD. RETURN VIA THE SAME ROUTE. ROUTE C: - MFULENI - NYANGA AND GUGULETU - FROM MFULENI VIA UNNAMED ROAD, THEN ALONG OLD STRAND - CAPE TOWN ROAD TO ITS JUNCTION WITH NATIONAL ROAD N2 AT SWARTKLIP JUNCTION. THEN VIA NATIONAL ROAD N2 AS FAR AS BORCHARDS QUARRY ROAD. THEN ALONG BORCHARDS QUARRY ROAD, NY108, OWEN DRIVE, MILLERS STREET, ZWELITSHA DRIVE, SITHANDATU AVENUE, TERMINUS STREET, NY78, NY1, NY109 TO TERMINUS AT HEIDEVELD STATION. RETURN JOURNEY VIA THE SAME ROUTE. ROUTE D - MFULENI - FAURE - FROM MFULENI VIA UNNAMED ROAD THEN ALONG OLD CAPE TOWN - STRAND ROAD AS FAR AS FAURE. RETURN VIA THE SAME ROUTE. KHAYELITSHA - SOMERSET WEST ***** FROM KHAYELITSHA BUS TERMINUS VIA KHAYELITSHA, LINK ROAD TO SITE C (SITE SERVICE CAMP), THROUGH SITE C TO SWARTKLIP ROAD, RIGHT ONTO KUILS RIVER FREEWAY, ONTO N2 TOWARDS SOMERSET WEST, LEFT R44, RIGHT MAIN ROAD, RIGHT CHURCH STREET TO SOMERSET WEST BUS TERMINUS. RETURN OVER THE REVERSE OF THE ABOUT ROUTE. ATLANTIS ****** A) ATLANTIS - SAXONSEA (INTERNAL) FROM C/O STARKE AND C. UYS VIA C UYS, KERRIA STREET, GARDENIA STREET, OVER CHAREL UYS STREET INTO GARDENIA STREET, GROSVENORE, PALMER, MEERMIN, REYGERSDAL, CHAREL UYS, SAMPSON RIGHT AROUND WESFLEUR, ANNA LANE VIA GROSVENOR TO SAXONSEA TERMINUS AND RETURN. B) ATLANTIS - CNR HEIN AND KLIPFONTEIN ROAD, CAPE TOWN METROPOLITAN AREA ** DEPART SAXONSEA TERMINUS, GROSVENOR, ANNA LANE, BRUTUS, CHAREL UYS, REYGERSDAL, MEERMIN, PALMER AVENUE, GROSVENOR INTO GARDENIA, KERRIA, CHAREL

UYS, DASSENBERG DRIVE, WESTCOAST ROAD, BLAAUWBERG (VIA TABLE VIEW SHOPPING CENTRE), KOEBERG ROAD, (VIA KILLARNEY TERMINUS), MONTAGUE DRIVE, BOSMANDAM ROAD, N7, VANGUARD DRIVE, KLIPFONTEIN ROAD, HEINS ROAD, LANSDOWNE ROAD, OTTERY ROAD, LONEDOWN ROAD, STONELANDS ROADS, SURREN ROAD, HANOVER PARK TERMINUS AND RETURN. C) ATLANTIS (WESFLEUR) - MAMRE AND RETURN FROM A.D.E. VIA WILLIAM GOURLAY, CHARLES PIERS, NIEL HARE ROAD, JOHN VAN NIEKERK STREET, CHAREL UYS DRIVE, CHRISTOPHER STARKE, CHAREL UYS DRIVE, OLD MAMRE/DARLING ROAD, MAMRE MAIN ROAD, AROUND TRAFFIC CIRCLE, ENON ROAD, PARADISE ROAD, SILVERSTREAM ROAD, TO CNR. OLD MAMRE/DARLING ROAD AND RETURN. D) ATLANTIS (WESFLEUR) - MALMESBURY AND RETURN FROM A.D.E. VIA WILLIAM GOURLAY, CHARLES PIERS, NIEL HARE ROAD, JOHN VAN NIEKERK STREET, CHAREL UYS, JOHAN VAN NIEKERK STREET, CHRISTOPHER STARKE, CHAREL UYS, MELKBOS STREET (ATLANTIS INDUSTRIA), KLEIN DASSENBERG DRIVE, Ν7 TOWARDS KALBASKRAAL ROAD, ONTO KALBASKRAAL ROAD, N7, ABBOTSDALE ROAD, DISIA STREET, ACACIA STREET, JAKARANDA STREET, ACRELAAN, FRAISIA STREET, GARDENTA STREET, HIVICUS STREET, LEEUBEKKIE STREET, HANEKOM STREET, GARDENIA STREET, IRIS STREET, JAKARANDA STREET, ZAMIA STRAAT, MALMESBURY TERMINUS AND RETURN. TO AND FROM MITCHELLS PLAIN ***** A) MITCHELLS PLAIN - NYANGA STATION ********************************* FROM THE TERMINUS IN MITCHELLS PLAIN (TOWN CENTRE), EISLEBEN ROAD OR WELTEVREDEN ROAD, LANSDOWNE ROAD, DUINEFONTEIN ROAD, NYANGA STATION AND RETURN. B) MITCHELLS PLAIN - MANNENBERG TERMINUS MITCHELLS PLAIN TERMINUS (TOWN CENTRE), EISLEBEN ROAD OR WELTEVREDEN ROAD. LANSDOWNE ROAD, VYGEKRAAL STREET, MANENBERG TERMINUS AND RETURN. C) MITCHELLS PLAIN - BLUE WATERS HOLIDAY RESORT ***** FROM TERMINUS IN MITCHELLS PLAIN (TOWN CENTRE), VIA SWARTKLIP ROAD TO THE MUNICIPAL OFFICE IN BLUE WATERS HOLIDAY RESORT AND RETURN. D) MITCHELLS PLAIN - SWARTKLIP INDUSTRIA FROM TERMINUS IN MITCHELLS PLAIN (TOWN CENTRE) VIA MORGENSTER TO THE TERMINUS AT SWARTKLIP INDUSTRIA AREA AND RETURN. E) MITCHELLS PLAIN - CROSSROADS FROM TERMINUS IN MITCHELLS PLAIN (TOWN CENTRE) VIA EISLEBEN ROAD TO TERMINUS IN CROSSROADS AND RETURN. F) MITCHELLS PLAIN TERMINUS - MITCHELLS PLAIN RAILWAY STATION BETWEEN TERMINUS IN MITCHELLS PLAIN (TOWN CENTRE) AND THE RAILWAY STATION IN MITCHELLS PLAIN AND RETURN. G) MITCHELLS PLAIN INTERNAL ROUTE

********* LENTEGEUR STATION BUS TERMINUS, LAVENDER ROAD, MERRYDALE ROAD, SNAPDRAGON ROAD, EISLEBEN ROAD, EROS WAY, MITCHELL AVENUE, MORGENSTER ROAD, WESTGATE MALL, MORGENSTER ROAD, DAGBREEK STREET, PARK ROAD, THE CEDARS, WELTEVREDEN, SPINE ROAD, CARAVELLE ROAD, MERRYDALE ROAD, SPINE ROAD, KATDORING STREET 6TH AVENUE 7TH AVENUE, TOWN CENTRE TERMINUS AND RETURN. H) STRANDFONTEIN - BUCK ROAD TERMINUS FROM STRANDFONTEIN (SUBURB OF MITCHELLS PLAIN) VIA STRANDFONTEIN ROAD, FIFTH AVENUE TO BUCK ROAD TERMINUS AND RETURN. I) STRANDFONTEIN - HANOVER PARK TERMINUS FROM STRANDFONTEIN (SUBURB OF MITCHELLS PLAIN) VIA STRANDFONTEIN ROAD, WETTON CIRCLE, LANSDOWNE ROAD TO HANOVER PARK TERMINUS AND RETURN TO STRANDFONTEIN. J) STRANDFONTEIN - MUIZENBERG ***** FROM STRANDFONTEIN (SUBURB OF MITCHELLS PLAIN) VIA BADEN POWELL DRIVE, ROYAL ROAD, BEACH ROAD TO ATLANTIC ROAD TERMINUS, MUIZENBERG AND RETURN VIA THE SAME ROUTE. K) MITCHELLS PLAIN - ATHLONE INDUSTRIA FROM MITCHELLS PLAIN (TOWN CENTRE) VIA WELTEVREDEN ROAD, LANSDOWNE ROAD, VANGUARD DRIVE, NEW TURFHALL ROAD, DAVID STREET, NOLL STREET, ANGELA STREET AND CLAUDE STREET TO ATHLONE INDUSTRIA AND RETURN VIA THE SAME ROUTE. THE FOLLOWING CONDITIONS ARE IMPOSED ON THIS OPERATING LICENCE IN RESPECT OF SCHEDULED BUS SERVICES. THE OPERATING LICENCE IS ISSUED FOR A PERIOD OF FIVE YEARS OR UNTIL THE CURRENT INTERIM CONTRACT IS REPLACED BY A NEGOTIATED CONTRACT (ENTERED INTO BETWEEN THE CITY OF CAPE TOWN AND THE GOLDEN ARROW BUS SERVICES) AS CONTEMPLATED IN SECTION 41 OF THE NATIONAL LAND TRANSPORT ACT (ACT 5 OF 2009), WHICHEVER OCCURS FIRST. WHERE THE INTERIM CONTRACT BETWEEN THE PROVINCIAL GOVERNMENT AND THE OPERATING LICENCE HOLDER (INCLUDING ALL ADDENDUMS TO THIS CONTRACT) IS TERMINATED, THE OPERATING LICENCE WILL BE CANCELLED SUMMARILY. WHERE THE INTERIM CONTRACT IS AMENDED SO AS TO CHANGE THE AUTHORITY CONVEYED BY THE OPERATING LICENCE, OR TO EXTEND THE DURATION OF THE CONTRACT, THE PROVINCIAL REGULATORY ENTITY MUST AMEND THE OPERATING LICENCE ACCORDINGLY. THE SERVICE TO WHICH THE OPERATING LICENCE RELATES MUST BE PROVIDED IN ACCORDANCE WITH THE VEHICLE OPERATOR AGREEMENT ENTERED INTO BETWEEN THE PROVINCIAL GOVERNMENT AND THE OPERATING LICENCE HOLDER. CHARTER SERVICE * * * * * * * * * * * * 1.FROM POINTS WITHIN A RADIUS OF 20 KM FROM THE OPERATOR'S PLACE OF BUSINESS AT CHRISTOPHER STARK ROAD, ATLANTIS TO PLACES SITUATED WITHIN AN AREA WITH A RADIUS OF 240 KILOMETRES AND RETURN. 2.FROM POINTS WITHIN A RADIUS OF 67 KM FROM THE OPERATOR'S PLACE OF BUSINESS AT 103 BOFORS CIRCLE, EPPING INDUSTRIA TO PLACES SITUATED WITHIN AN AREA WITH A RADIUS OF 240 KILOMETRES AND RETURN. 3. FROM POINTS WITHIN THE MAGISTERIAL DISTRICTS OF BELLVILLE, CAPE TOWN, SIMONSTOWN, WYNBERG, GOODWOOD, KUILS RIVER AND BRACKENFELL TO PLACES SITUATED WITHIN AN AREA WITH A RADIUS OF 240 KILOMETRES AND RETURN

4.FROM POINTS WITHIN A RADIUS OF 20KM FROM MAMRE TO PLACES SITUATED WITHIN AN AREA WITH A RADIUS OF 240 KILOMETRES AND RETURN. CONVEYANCE BY TENDER OR CONTRACT: CONVEYANCE UNDERTAKEN AS AND WHEN REQUIRED - THE CONVEYANCE BY CONTRACT OR AGREEMENT WITH ANY INDUSTRIAL OR COMMERCIAL CONCERN ON THE FOLLOWING ROUTES: (A) WITHIN THE MAGISTERIAL DISTRICT OF THE CAPE, BELLVILLE, WYNBERG, GOODWOOD, KUILS RIVER AND SIMONSTOWN OF THE EMPLOYEES IN THE EMPLOY OF SUCH CONCERN BETWEEN RESIDENTIAL AREA AND PLACE OF EMPLOYMENT WITHIN THE MAGISTERIAL DISTRICTS OF THE CAPE, BELLVILLE, WYNBERG, GOODWOOD, KUILS RIVER AND SIMONSTOWN ALONG ANY EXISTING BUS ROUTE OPERATED BY THE HOLDER OR ALONG ANY COMBINATION OF SUCH ROUTES WITH A DEVIATION FROM OR TO POINTS SITUATED ON EXISTING BUS ROUTES TO OR FROM POINTS SITUATED WITHIN A RADTUS OF 3 KM FROM SUCH ROUTES AND RETURN. TIMETABLE: AS AND WHEN REQUIRED. SCALE OF CHARGES: AS CONTRACTED (B) PERSONS ATTENDING SOCIAL FUNCTIONS OR OTHER PLACES OF AMUSEMENT OR SIGHTSEEING TOURS TO PLACES OF INTEREST OR ATTENDING PICNICS AND SPORTS. FROM ANY PLACE SITUATED NOT MORE THAN 2KM FROM ANY OTHER PLACE SITUATED NOT MORE THAN 2 KM FROM AN EXISTING AUTHORISED ROUTE OF THE HOLDER. (C) PERSONS ATTENDING HOSPITALS OR CLINICS FOR THE PURPOSE OF RECEIVING MEDICAL TREATMENT OR UNDERGOING MEDICAL EXAMINATIONS FROM ANY PLACE SITUATED NOT MORE THAN 2 KM FROM ANY EXISTING AUTHORISED ROUTE OR THE HOLDER TO HOSPITALS OR CLINICS SITUATED NOT MORE THAN 2KM FROM AN EXISTING AUTHORISED ROUTE OF THE HOLDER AND RETURN. GENERIC CONDITIONS IMPOSED ON THIS OPERATING LICENCE IN TERMS OF SECTION 57(5) OF THE NLTA 5/2009: A).THAT THE SERVICE AUTHORIZED BY THE OPERATING LICENCE IS PROVIDED WITH Α VEHICLE THAT IS AT ALL TIMES COMPLIANT WITH THE CONDITIONS OF THE NATIONAL ROAD TRAFFIC ACT (93 OF 1996) AND THE NATIONAL LAND TRANSPORT ACT (ACT 5 OF 2009). B).THAT THE SERVICE AUTHORIZED BY THE OPERATING LICENCES IS AT ALL TIMES PROVIDED IN A MANNER THAT IS SAFE FOR PASSENGERS AND THAT PASSENGERS ARE AT ALL TIMES TREATED WITH RESPECT AND DIGNITY. C).THAT THE OPERATING LICENCE ONLY BE USED IN RESPECT OF THE VEHICLE SPECIFIED THEREIN. D).THE OPERATOR MUST ENSURE THAT THE DRIVER OF THE VEHICLE SPECIFIED IN THE OPERATING LICENCE IS PROPERLY LICENCED AND HOLD THE REQUIRED PROFESSIONAL DRIVING PERMIT (PRDP). E).THAT THE OPERATOR AND HIS OR HER AUTHORISED EMPLOYEES ALWAYS MAINTAIN GOOD RELATIONS WITH THE GOVERNMENT DEPARTMENTS. F). THE OPERATOR OR HIS OR HER AUTHORISED EMPLOYEES MAY NOT THREATEN OR INTIMIDATE ANY PERSON OR FELLOW OPERATORS. G).WHERE THE OPERATOR OR HIS OR HER AUTHORISED EMPLOYEES IS INVOLVED IN

VIOLENT CONFRONTATIONS, THE OPERATING LICENCE WILL BE SUMMARILY CANCELLED USING THE PROVISIONS OF SECTION 79 OF THE NLTA. H). THE OPERATOR AND HIS OR HER AUTHORISED EMPLOYEES MAY NOT DISRUPT ANY GOVERNMENT MEETINGS. I). THE VEHICLE SPECIFIED IN THIS OPERATING LICENCE IS REGISTERED IN THE NAME OF THE OPERATING LICENCE HOLDER J).A DUPLICATE ORIGINAL OPERATING LICENCE MARKED "FOR THE FILE" HAS BEEN ISSUED FOR THE SAME VEHICLE. THE SERIAL NUMBER OF THIS FACE VALUE DOCUMENT IS 3440602. THIS DUPLICATE DOCUMENT MUST BE KEPT IN A SAFE PLACE BY THE OPERATOR (NOT IN THE VEHICLE) AND CANNOT BE USED TO PROVIDE ANY FORM OF PUBLIC TRANSPORT SERVICE. K.WHERE THE ORIGINAL OPERATING LICENCE "MARKED FOR THE VEHICLE" IS LOST OR DAMAGED, THE HOLDER MUST IMMEDIATELY APPLY FOR A DUPLICATE OPERATING LICENCE. THE DUPLICATE ORIGINAL OPERATING LICENCE MARKED "FOR THE FILE" MAY HOWEVER BE USED BY THE OPERATOR DURING COURT CASES TO SHOW THAT THE VEHICLE IS LINKED TO A VALID OPERATING LICENCE. L).WHERE THE DUPLICATE ORIGINAL OPERATING LICENCE MARKED "FOR THE FILE" IS USED TO PROVIDE A PUBLIC TRANSPORT SERVICE WITH A VEHICLE NOT SPECIFIED THEREIN (DIFFERENT REGISTRATION, CHASSIS OR ENGINE NUMBER), THE OPERATING LICENCE WILL BE SUMMARILY WITHDRAWN USING THE PROVISIONS OF SECTION 79 OF THE NATIONAL LAND TRANSPORT ACT (ACT NO.5 OF 2009). IN SUCH CASES, THE OPERATOR WILL HAVE TO SURRENDER BOTH ORIGINAL OPERATING LICENCES AS WELL AS DISTINGUISHING MARKS RELATING TO THE SERVICE. OP.8246965. (2) G.A.B.S. (PTY) LTD ID NO 920123407. (3) DISTRICT: GANYESA. POSTAL ADDRESS: P.O. BOX 1795, CAPE TOWN, 8000. (4) NEW APPLICATION. (5) 1 X 91 PASSENGERS. (6) THE CONVEYANCE OF PERSONS ON A PARTICULAR BUS ROUTE. (7) AUTHORITY: BUS ROUTES: ****** PASSENGERS AND THEIR PERSONAL EFFECTS, LUGGAGE AND PARCELS WITHIN THE MAGISTERIAL DISTRICTS OF THE CAPE, WYNBERG, BELLVILLE, SIMONSTOWN, GOODWOOD AND KUILSRIVER AND PASSENGERS AND THEIR PERSONAL EFFECTS, LUGGAGE AND PARCELS OVER THE FOLLOWING ROUTES CITY - BLOUBERG - MELKBOSSTRAND - FROM RIEBEECK STREET, ADDERLEY STREET, HEERENGRACHT, HERTZOG BOULEVARD, PIROW STREET, NATIONAL ROAD, MARINE DRIVE, PAARDEN ISLAND ROAD, CARLISLE STREET, NEPTUNE STREET, SERVICE ROAD, SECTION STREET, KOEBERG ROAD TO KILLARNEY, THEN BLOUBERG MAIN ROAD, OTTO DU PLESSIS DRIVE, SIR DAVID BAIRD DRIVE, BLOUBERG, THEN ALONG SIR BAIRD DRIVE, OTTO DU PLESSIS DRIVE, 11TH AVENUE (MELKBOSSTRAND), MOSTERT STREET, TO TERMINUS ΙN 6TH AVENUE: RETURNING VIA 6TH AVENUE, OTTO DU PLESSIS DRIVE, THEN SAME ROUTE AS FAR AS HEERENGRACHT, HANS STRIJDOM AVENUE, LONG STREET TO RIEBEECK STREET. SCOTTSDENE (KRAAIFONTEIN) - HOCROFT FARM - DURBANVILLE

FROM SCOTTSDENE (KRAAIFONTEIN) ALONG THE OLD PAARL ROAD LEFT INTO AND ALONG THE FISANTEKRAAL - AGTER PAARL ROAD THEN LEFT INTO AND ALONG THE MALMESBURY - DURBANVILLE ROAD TO A TERMINAL POINT IN DURBANVILLE. RETURN VIA THE SAME ROUTE . BELLVILLE STATION - KRAAIFONTEIN - SCOTTSDENE AND DE NOVO FROM BLANCKENBERG STREET AND/OR CHARL MALAN STREET ALONG RAILWAY STREET, WILSHAMER STREET, CHARL MALAN STREET, DURBAN STREET, VOORTREKKER ROAD, OLD PAARL ROAD, AS FAR AS DE NOVO - RETURNING VIA OLD PAARL ROAD, VOORTREKKER ROAD, DURBAN STREET, RAILWAY STREET, BLANCKENBERG STREET AND WILSHAMMER STREET TO CHARL MALAN STREET. BELLVILLE STATION - BLACKHEATH - LAYMORE FARM FROM BELLVILLE STATION, VIA SOUTH STREET, BLANCKENBERG STREET, WILSHAMMER STREET, CHARL MALAN STREET, VOORTREKKER ROAD, STRAND ROAD, STATION ROAD ΤO KUILS RIVER STATION, RETURNING TO STRAND ROAD AND CONTINUING AS FAR AS: A. JUNCTION OF WIMBLEDON ROAD, THEN ALONG WIMBLEDON ROAD TO B.M.C. MOTOR COMPANY WORKS, RETURNING VIA SAME ROUTE TO BELLVILLE STATION. B. LAYMORE FARM, RETURNING VIA SAME ROUTE TO BELLVILLE STATION. EERSTE RIVER - KLEINVLEI FROM EERSTE RIVER STATION VIA THE STRAND ROAD THEN ALONG KLEINVLEI STREET AND KEEROM STREET TO A POINT AT THE END OF THE EXISTING KEEROM STREET NEAR ITS INTERSECTION WITH PROTEA AVENUE. RETURN VIA THE SAME ROUTE TO EERSTE RIVER STATION. MOWBRAY - CALTEX REFINERY - POTSDAM FROM MOWBRAY VIA DURBAN ROAD, KLIPFONTEIN ROAD, ATHLONE, KLIPFONTEIN ROAD, VANGUARD DRIVE, GUNNERS CIRCLE, VANGUARD DRIVE AND BOUNDARY ROAD AND MALMESBURY NATIONAL ROAD (N7), TO CALTEX (AFRICA) LIMITED REFINERY AND POTSDAM. KILLARNEY - NUCLEAR POWER STATION AT DUINEFONTEIN FROM THE CAMBRIDGE HOTEL, MILNERTON VIA KOEBERG ROAD TO KILLARNEY THEN VIA BLOUBERG MAIN ROAD, OTTO DU PLESSIS DRIVE, SIR DAVID BAIRD DRIVE, BLOUBERG THEN ALONG SIR DAVID BAIRD DRIVE, OTTO DU PLESSIS DRIVE, 11TH AVENUE (MELKBOSSTRAND) MOSTERT STREET AS FAR AS MELKBOSSTRAND TERMINUS IN 6TH AVENUE THEN ALONG THE DUINEFONTEIN ROAD AS FAR AS THE NUCLEAR POWER STATION AT DUINEFONTEIN. RETURN VIA THE SAME ROUTE. HANOVER PARK - FIRGROVE (DIRECT) ***** FROM FIRGROVE STATION ROAD, INTO VOORTREKKER ROAD PASS FAURE STATION, LEFT INTO THE STELLENBOSCH NATIONAL ROAD, RIGHT INTO OLD STRAND ROAD, LEFT INTO THE KUILS RIVER NATIONAL ROAD, RIGHT INTO THE SWARTKLIP ROAD, OVER THE RAILWAY CROSSING TO CROSSROADS AT PHILIPPI. ALONG LANSDOWNE ROAD INTO HANOVER PARK AVENUE, SURRAN ROAD, STONELANDS ROAD, LONSTON ROAD, TO A

TERMINAL POINT IN LANSPORT ROAD, HANOVER PARK TERMINUS. RETURN VIA THE SAME ROUTE. FIRGROVE - HANOVER PARK (VIA COAST ROAD) FROM FIRGROVE STATION VIA OLD STRAND ROAD LEFT INTO AND ALONG STELLENBOSCH ROAD OVER NATIONAL ROAD (N2) BRIDGE INTO THE COASTAL ROAD (BADEN POWELL DRIVE) RIGHT INTO AND ALONG SWARTKLIP ROAD LEFT INTO LANSDOWNE ROAD RIGHT INTO HEIN ROAD LEFT INTO LANSDOWNE ROAD AS FAR AS HANOVER PARK TERMINUS. RETURN VIA THE SAME ROUTE. DASSENBERG - KILLARNEY FROM DASSENBERG - SIDING AND CHATSWORTH ALONG THE LOCAL ROAD TO ITS INTERSECTION WITH CAPE TOWN/MALMESBURY NATIONAL ROAD (N7) ALONG THE NATIONAL ROAD TO ITS INTERSECTION WITHIN THE ROAD LEADING TO POTSDAM. THROUGH POTSDAM TO AN INTERCHANGE POINT AT KILLARNEY. RETURN VIA SAME ROUTE. KILLARNEY - HANOVER PARK FROM KILLARNEY VIA KOEBERG ROAD, PLATTERKLOOF ROAD, MALMESBURY NATIONAL ROAD (N7), VANGUARD DRIVE, HEIN ROAD AND LANSDOWNE ROAD TO HANOVER PARK TERMINUS. RETURN VIA SAME ROUTE. DASSENBERG SIDING - CAPE TOWN VIA NATIONAL ROAD FROM DASSENBERG SIDING VIA CHATSWORTH AND GROENRIVIER ONTO AND ALONG THE NATIONAL ROAD (N7), KOEBERG ROAD, VOORTREKKER ROAD, ALBERT ROAD, RUSSEL STREET, SIR LOWRY ROAD, PIROW STREET OVER PIROW BRIDGE TO TERMINAL POINT ON THE CAPE TOWN GOLDEN ACRE. RETURN VIA THE SAME ROUTE, SUBJECT TO THE CONDITION THAT ON THE FORWARD JOURNEY TO CAPE TOWN NO PASSENGERS BE PICKED UP ALONG THE NATIONAL ROAD (N7) AND ON THE RETURN JOURNEY FROM CAPE TOWN NO PASSENGERS BE SET DOWN ALONG THE NATIONAL ROAD (N7). MALMESBURY ROUTE DESCRIPTION: A) MALMESBURY VIA ABBOTSDALE/KILLARNEY - CAPE TOWN DEPART MALMESBURY TERMINUS IN ZAMIA STREET, LEFT JAKARANDA, LEFT UNKNOWN STREET, LEFT IRIS, RIGHT GARDENIA, RIGHT HANEKOM, LEFT LEEUBEKKIE, LEFT HIVICUS, RIGHT GARDENIA, LEFT FRAISIA, LEFT ACRELAAN, RIGHT JAKARANDA, RIGHT ACACIA, LEFT DISIA, RIGHT ABBOTSDALE ROAD, LEFT N7, RIGHT POTSDAM, KOEBERG ROAD, (VIA KILLARNEY) KOEBERG ROAD, RIGHT VOORTREKKER ROAD, RIGHT AROUND SALT RIVER TRAFFIC CIRCLE INTO ALBERT ROAD, NEWMARKET ROAD, STRAND STREET EXT., LEFT BUITEKANT STREET TO CAPE TOWN, GOLDEN ACRE. B) CAPE TOWN - MALOMESBURY VIA KILLARNEY/ABBOTSDALE DEPART FROM CAPE GOLDEN ACRE, TO BUITEKANT STREET RIGHT STRAND STREET EXT, NEWMARKET ROAD, ALBERT ROAD, INTO SALT RIVER TRAFFIC CIRCLE ARUND LEFT VOORTREKKER ROAD, LEFT KOEBERG ROAD (VIA KILLARNEY) KOEBERG ROAD, POTSDAM, LEFT N7 RIGHT ABBOTDALE ROAD, LEFT DISIA, RIGHT ACACIA, LEFT JAKARANDA, LEFT ACRELAAN RIGHT FRAISIA RIGHT GARDENIA LEFT HIVICUS, RIGHT LEEUBEKKIE RIGHT HANEKOM LEFT GARDENIA, LEFT IRIS, RIGHT UNKNOWN STREET, RIGHT JAKARANDA, RIGHT ZAMIA STREET, TO MALMESBURY TERM. C) CAPE TOWN - WESBANK (MALMESBURY) VIA KILLARNEY/ABBOTSDALE

DEPART FROM CAPE TOWN TO BUITEKANT STREET RIGHT, RIGHT STRAND STREET EXT., NEWMARKET ROAD, ALBERT ROAD, INTO SALT RIVER TRAFFIC CIRCLE AROUND LEFT VOORTREKKER ROAD, LEFT KOEBERG (VIA KILLARNEY) KOEBERG ROAD, POTSDAM, LEFT N7 RIGHT ABBOTSDALE ROAD, LEFT DISIA, RIGHT ACACIA, LEFT JAKARANDA, LEFT ACRELAAN, RIGHT FRAISIA, RIGHT GARDENIA, LEFT HIVICUS, RIGHT LEEUBEKKIE, RIGHT HANEKOM, LEFT GARDENIA, LEFT IRIS, RIGHT UNKNOWN STREET, RIGHT JAKARANDA, RIGHT ZAMIA STREET, IN VIA MALMESBURY TERM VIA IRIS ROAD, ALPHA, RIGHT MYRTLE ROAD, RIGHT THEN WESTBANK PARKING AREA. D) WESBANK (MALMESBURY) - CAPE TOWN VIA ABBOTSDALE/KILLARNEY DEPART FROM WESBANK PARKING AREA, THEN LEFT MYRTLE ROAD, RIGHT ALPHA, IRIS ROAD VIA MALMESBURY TERMINUS IN ZAMIA STREET, LEFT JAKARANDA, LEFT UNKNOWN STREET, LEFT IRIS, RIGHT GARDENIA, RIGHT HANEKOM, LEFT LEEUBEKKIE, LEFT HIVICUS, RIGHT GARDENIA, LEFT FRAISIA, LEFT ACRELAAN, RIGHT JAKARANDA, RIGHT ACACIA, LEFT DISIA, RIGHT ABBOTSDALE ROAD, LEFT N7, RIGHT POTSDAM, KOEBERG ROAD, (VIA KILLLARNEY) KOEBERG ROAD, RIGHT VOORTREKKER ROAD, RIGHT AROUND SALT RIVER TRAFFIC CIRCLE INTO ALBERT ROAD, NEWMARKET ROAD, STRAND STREET EXT., LEFT BUITEKANT STREET TO CAPE TOWN GOLDEN ACRE. E) MALMESBURY - A.D.E. VIA ABBOTSDALE/KALBASKRAAL/ATLANTIS IND DEPART MALMESBURY TERMINUS IN ZAMIA STREET, LEFT JAKARANDA, LEFT UNKNOWN STREET, LEFT IRIS, RIGHT GARDENIA, RIGHT HANEKOM, LEFT LEEUBEKKIE, LEFT HIVICUS, RIGHT GARDENIA, LEFT FRAISIA, LEFT ACRELAAN, RIGHT JAKARANDA, RIGHT ACACIA, LEFT DISIA, RIGHT ABBOTSDALE ROAD, LEFT N7, LEFT INTO KALBASKRAAL ROAD, THEN RETURN VIA KALBASKRAAL ROAD TOWARDS N7, THEN TURN LEFT ONTO N7, RIGHT KLEIN DASSENBERG DRIVE, RIGHT MELKBOS (ATLANTIS IND), LEFT CHRISTOPHER STARKE, THEN ACROSS CHAREL UYS INTO CHRISTOPHER STARKE, LEFT JOHN VAN NIEKERK, THEN OVER CHAREL UYS INTO JOHAN VAN NIEKERK, THEN RIGHT NEIL HARE, RIGHT CHARLES PIERS, RIGHT VIA WILLIAM GOURLAY TO A.D.E. F) A.D.E. MALMESBURY VIA ATLANTIS IND/KALBASKRAAL/ABBOTSDALE DEPART FROM A.D.E. TO GOURLAY WILLIAM VIA LEFT CHARLES PIERS, LEFT NEIL HARE, THEN LEFT JOHN VAN NIEKERK, INTO CHAREL UYS, THEN OVER JOHAN VAN NIEKERK, CHRISTOPHER STARKE, INTO CHAREL UYS, THEN CHRISTOPHER STARKE, RIGHT (ATLANTIS IND) MELKBOS LEFT KLEIN DASSENBERG DRIVE, LEFT N7 ONTO TURN RIGHT N7 RIGHT TOWARDS KALBASKRAAL ROAD, VIA THEN RETURN RIGHT ABBOTSDALE ROAD, LEFT DISIA, RIGHT ACACIA, LEFT JAKARANDA, LEFT ACRELAAN, RIGHT FRAISIA, RIGHT GARDENIA, LEFT HIVICUS, RIGHT LEEUBEKKIE RIGHT HANEKOM, LEFT GARDENIA, LEFT IRIS, RIGHT UNKNOWN STREET, JAKARANDA, RIGHT ZAMIA STREET, TO MALMESBURY TERM. G) MALMESBURY VIA ABBOTSDALE/KALBASKRAAL/KILLARNEY - CAPE TOWN DEPART MALMESBURY TERMINUS IN ZAMIA STREET, LEFT JAKARANDA, LEFT UNKNOWN STREET, LEFT IRIS, RIGHT GARDENIA, RIGHT HANEKOM, GARDENIA, RIGHT HANEKOM, LEFT LEEUBEKKIE, LEFT HIVICUS, RIGHT GARDENIA, LEFT FRAISIA, LEFT ACRELAAN, RIGHT JAKARANDA, RIGHT ACACIA, LEFT DISIA, RIGHT ABBOTSDALE ROAD, LEFT Ν7, RIGHT POTSDAM, KOEBERG ROAD, (VIA KILLARNEY) KOEBERG ROAD, RIGHT

VOORTREKKER ROAD, RIGHT AROUND SALT RIVER TRAFFIC CIRCLE INTO ALBERT ROAD, NEWMARKET ROAD, STRAND STREET EXT., LEFT BUITEKANT STREET TO CAPE TOWN GOLDEN ACRE. H) CAPE TOWN - MALMESBURY VIA KILLARNEY / KALBASKRAAL / ABBOTSDALE DEPART FROM CAPE TOWN GOLDEN ACRE TO BUITEKANT STREET, RIGHT STRAND STREET. EXT NEWMARKET ROAD, ALBERT ROAD, INTO SALT RIVER TRAFFIC CIRCLE AROUND LEFT VOORTREKKER ROAD, LEFT KOEBERG ROAD, (VIA KILLARNEY) KOEBERG ROAD, POTSDAM LEFT N7 RIGHT ABBOTSDALE ROAD, LEFT DISIA LEFT JARKANDA, RIGHT ACRELAAN, RIGHT FRAISIA, RIGHT GARDENIA LEFT HIVICUS, RIGHT LEEUBEKKIE, RIGHT HANEKOM, LEFT GARDENIA, LEFT IRIS RIGHT UNKNOWN STREET, RIGHT JAKARANDA, RIGHT ZAMIA STREET, TO MALMESBURY TERM. I) MALMESBURY - PHILIDELHIA DEPART MALMESBURY TERMINUS VIA MALMESBURY MAIN ROAD, LEFT OLD MAMRE/DARLING ROAD, LEFT PHILAPDELPHIA ROAD TO PHILADELPHIA TERMINUS. J) PHILADELPHIA - MALMESBURY DEPART FROM RIGHT PHILAPDELPHIA ROAD TO PHILADELPHIA TERMINUS, RIGHT OLD MAMRE/DARLING ROAD, MALMESBURY TERMINUS VIA MALMESBURY MAIN ROAD. K) MALMESBURY - DASSENBERG VIA ABBOTSDALE/KALBASKRAAL DEPART MALMESBURY TERMINUS IN ZAMIA STREET, LEFT JAKARANDA, LEFT UNKNOWN STREET, LEFT IRIS, RIGHT GARDENIA, RIGHT HANEKOM, LEFT LEEUBEKKIE, LEFT HIVICUS, RIGHT GARDENIA, LEFT FRAISIA, LEFT ACRELAAN, RIGHT JAKARANDA, RIGHT ACACIA, LEFT DISIA, RIGHT ABBOTSDALE ROAD, RIGHT N7 LEFT DASSENBERG MAIN ROAD TO DASSENBERG TERMINUS L) DASSENBERG - MALMESBURY ***** DEPART FROM DASSENBERG TERM TO DASSEBERG MAIN ROAD, RIGHT DARLING ROAD/OLD MAMRE INTO MALMESBURY ROAD, VIA MALMESBURY. M) MALMESBURY - DASSENBERG ***** DEPART MALMESBURY TERMINUS VIA MALMESBURY ROAD LEFT INTO OLD MAMRE/DARLING ROAD, LEFT DASSENBERG MAIN ROAD TO DASSENBERG TERMINUS. N) CHATSWORTH VIA DASSENBERG - MALMESBURY DEPART CHATSWORTH TERMINUS IN QUEENS ROAD, LEFT HUDSONSEN ROAD, RIGHT 1ST AVENUE, LEFT MALMESBURY ROAD, RIGHT LINKS, RIGHT MOUNTVIEW ROAD, RIGHT 2ND AVENUE, LEFT ABBOT STREET, RIGHT 5TH AVENUE INTO CHATSWORTH MAIN ROAD, LEFT DASSENBERG MAIN ROAD, LEFT N7, VIA MALMESBURY ROAD TO MALMESBURY TERMINUS. O) MALMESBURY - CHATSWORTH VIA DASSENBERG DEPART FROM MALMESBURY TERMINUS TO MALMESBURY ROAD VIA N7 RIGHT DASSENBERG MAIN ROAD, RIGHT CHARTWORTH MAIN ROAD, INTO 5TH AVENUE, LEFT ABBOT STREET, RIGHT 2ND AVENUE LEFT MOUNTVIEW ROAD LEFT LINKS, LEFT MALMESBURY ROAD,

RIGHT 1ST AVENUE, LEFT HUDSONSEN ROAD, RIGHT QUEENS ROAD, IN CHATWORTH TERM. P) DARLING - MALMESBURY ***** DEPART DARLING TERMINUS IN 17TH AVENUE, LEFT DURBAN ROAD, LEFT CALEDON, RIGHT CHURCH STREET, LEFT INTO OLD MAMRE/DARLING STREET, LEFT MALMESBURY ROAD TO TERMINUS. Q) MALMESBURY - DARLING DEPART FROM TERMINUS TO MALMESBURY RIGHT DARLING/OLD MAMRE INTO RIGHT CHURCH STREET LEFT CALEDON, RIGHT DURBAN ROAD, RIGHT 17TH AVENUE DARLING TERMINUS. MALMESBURY - CAPE TOWN NOT MORE THAN 15 RESIDENTS OF MALMESBURY AND KALBASKRAAL AND RESIDENTS OF MALMESBURY, ABBOTSDALE, KALBASKRAAL AND VAN SCHOORSDRIF - EMPLOYED OR AT SCHOOL IN CAPE TOWN AND VICINITY - BETWEEN WESBANK, MALMESBURY AND THE STATION DECK, CAPE TOWN VIA - THE SAME ROUTE. ABBOTSDALE - CAPE TOWN FROM MALMESBURY ALONG NATIONAL ROAD, AS FAR AS ROAD LEADING TO ABBOTSDALE, THEN THROUGH ABBOTSDALE AND KALBASKRAAL BACK INTO AND ALONG THE NATIONAL ROAD, TYGERVALLEY ROAD, KOEBERG ROAD, THROUGH MILNERTON AND BROOKLYN INTO MAITLAND THEN VIA VOORTREKKER ROAD, ALBERT ROAD, RUSSEL STREET, SIR LOWRY ROAD AND PIROW STREET, TO TERMINAL POINT ON THE CAPE TOWN STATION DECK. RETURNING VIA THE SAME ROUTE AS FAR AS THE TERMINAL POINT IN ABBOTSDALE, THEN BACK ONTO AND ALONG THE OLD CAPE TOWN/MALMESBURY ROAD INTO MALMESBURY. PHILADELPHIA - CAPE TOWN ***** FROM MALMESBURY ALONG THE OLD MALMESBURY/CAPE TOWN ROAD AS FAR AS THE ROAD LEADING INTO ABBOTSDALE - RETURNING TO MALMESBURY VIA THE SAME ROUTE AND THEN VIA NATIONAL ROAD, THROUGH PHILADELPHIA TO VAN SCHOORSDRIFT, THEN VIA STEELWATER AND KALKFONTEIN, BACK ONTO AND ALONG THE NATIONAL ROAD AND KOEBERG ROAD, THROUGH MILNERTON INTO MAITLAND, THEN VIA VOORTREKKER ROAD, ALBERT ROAD, RUSSEL STREET, SIR LOWRY ROAD AND PIROW STREET TO TERMINAL POINT ON THE CAPE TOWN STATION DECK. RETURNING VIA THE SAME ROUTE AS FAR AS THE TERMINAL POINT IN ABBOTSDALE THEN BACK ONTO AND ALONG THE NATIONAL ROAD INTO MALMESBURY. KALBASKRAAL - CAPE TOWN ****** FROM MALMESBURY ALONG OLD MALMESBURY/CAPE TOWN ROAD INTO ABBOTSDALE THEN RETURNING TO AND ALONG SAME ROAD THROUGH KALBASKRAAL ONTO AND ALONG THE NATIONAL ROAD, TIGERVALLEY ROAD AND KOEBERG ROAD, THROUGH MILNERTON INTO MAITLAND THEN VIA VOORTREKKER ROAD, ALBERT ROAD, RUSSEL STREET, SIR LOWRY ROAD, PIROW STREET TO TERMINAL POINT ON THE CAPE TOWN STATION DECK. RETURNING VIA THE SAME ROUTE. MALMESBURY - CAPE TOWN (NATIONAL ROAD) FROM MALMESBURY ALONG NATIONAL ROAD AND KOEBERG ROAD, THROUGH MILNERTON INTO MAITLAND THEN VIA VOORTREKKER ROAD, ALBERT ROAD, RUSSEL STREET, SIR LOWRY ROAD, PIROW STREET TO TERMINAL POINT ON THE CAPE TOWN STATION DECK.

RETURN VIA THE SAME ROUTE.

MAMRE - CAPE TOWN (VIA PELLA) -***** FROM MAMRE VIA MAMRE LOCAL ROAD, DARLING ROAD AND MISSION ROAD TO PELLA, BACK ONTO AND ALONG THE DARLING ROAD AND CAPE TOWN/MALMESBURY NATIONAL ROAD, ALONG NATIONAL ROAD AND KOEBERG ROAD THROUGH POTSDAM, KILLARNEY, MILNERTON AND BROOKLYN ONTO VOORTREKKER ROAD, NEWMARKET STREET, RUSSEL STREET, SIR LOWRY ROAD, PIROW STREET, OVER PIROW BRIDGE TO TERMINAL POINT ON CAPE TOWN STATION DECK. RETURN VIA THE SAME ROUTE. MAMRE - CAPE TOWN VIA PELLA, PAARL/CAPE TOWN AND MALMESBURY/CAPE TOWN NATIONAL ROAD: ** FROM MAMRE VIA LOCAL ROAD, DARLING ROAD AND MISSION ROAD INTO PELLA, THEN VIA DARLING ROAD, MALMESBURY/CAPE TOWN NATIONAL ROAD, PAARL/CAPE TOWN NATIONAL ROAD, KOEBERG ROAD, VOORTREKKER ROAD, ALBERT ROAD, NEWMARKET STREET, RUSSEL STREET, SIR LOWRY ROAD, PIROW STREET OVER PIROW BRIDGE TO CAPE TOWN STATION DECK. RETURN VIA THE SAME ROUTE. MAMRE - CAPE TOWN (VIA MELKBOSSTRAND) ******************************* FROM MAMRE VIA MAMRE LOCAL ROAD AND DARLING ROAD TO ITS INTERSECTION WITH CAPE TOWN/DARLING ROAD, ALONG MELKBOSSTRAND/DARLING ROAD TO MELKBOSSTRAND, THEN ALONG THE COAST ROAD TO BLOUBERGSTRAND, THEN VIA KILLARNEY, MILNERTON AND BROOKLYN ONTO VOORTREKKER ROAD AT MAITLAND, CONTINUING ALONG VOORTREKKER ROAD, ALBERT ROAD, NEWMARKET STREET, RUSSEL STREET, SIR LOWRY ROAD, PIROW STREET OVER PIROW BRIDGE TO TERMINAL POINT ON THE CAPE TOWN STATION DECK. RETURN VIA THE SAME ROUTE. MAMRE - CAPE TOWN (VIA DASSENBERG, CHATSWORTH AND ADDERLEY ROAD) FROM MAMRE VIA SAXONWORLD, CHATSWORTH AND DASSENBERG ONTO NATIONAL ROAD, THEN VIA PHILADELPHIA, ADDERLEY ROAD, DURBANVILLE, BELLVILLE, VOORTREKKER ROAD, ALBERT ROAD, NEWMARKET STREET, RUSSEL STREET, SIR LOWRY ROAD, PIROW STREET OVER PIROW BRIDGE TO TERMINAL POINT ON THE CAPE TOWN STATION DECK. RETURN VIA THE SAME ROUTE. DARLING - MAMRE - CAPE TOWN (VIA PAARDEN EILAND) FROM TERMINAL POINT AT THE ENTRANCE TO THE TOWNSHIP AT DARLING, THROUGH MAMRE ALONG DARLING ROAD TO ITS JUNCTION WITH THE MALMESBURY/CAPE TOWN NATIONAL ROAD, THEN VIA POTSDAM, KILLARNEY, MILNERTON, KOEBERG ROAD, WYATT STREET (PAARDEN EILAND) SECTION STREET, MARINE DRIVE, TABLE BAY BOULEVARD (WOODSTOCK), LOWER CHURCH STREET, NEW MARKET STREET, RUSSEL STREET, SIR LOWRY ROAD, PIROW STREET, PIROW BRIDGE TO TERMINAL POINT ON CAPE TOWN STATION DECK. RETURN VIA THE SAME ROUTE. NYANGA/GUGULETU TO CALTEX REFINERY/POTSDAM FROM NYANGA TERMINUS VIA GUGULETU AND ROADS NY6 AND NY1 TO KLIPFONTEIN ROAD THEN VIA: (A) VANGUARD DRIVE (AND LANGA) AND GUNNERS CIRCLE; AND/OR (B) NYANGA WEST ROAD, BOUNDARY ROAD, VANGUARD DRIVE, MALMESBURY NATIONAL ROAD TO CALTEX (AFRICA) LIMITED REFINERY AND POTSDAM AND RETURN VIA THE SAME ROUTE. MFULENI TO KUILS RIVER STATION VIA BLACKHEATH STATION: ROUTE A:- FROM MFULENI TOWNSHIP VIA UNNAMED ACCESS ROAD. FROM TOWNSHIP, UNNAMED ROAD, UNNAMED ROAD, UNNAMED ROAD, UNNAMED ROAD, UNNAMED ROAD, UNNAMED ROAD, MAIN ROAD, CAMPAGNE STREET, FABRIEK STREET, UNNAMED ROAD,

SAMMY ROAD, STATION ROAD. RETURN VIA THE SAME ROUTE. ROUTE B - MFULENI TO KUILS RIVER STATION VIA NOOIENSFONTEIN ROAD - FROM MFULENI TOWNSHIPS VIA UNNAMED ROAD. FROM TOWNSHIPS, UNNAMED ROAD, NOOIENSFONTEIN ROAD, RAILWAY BRIDGE, DE KUILERN STREET, MURRAY STREET, UNNAMED ROAD, SAMMY ROAD, STATION ROAD. RETURN VIA THE SAME ROUTE. ROUTE C: - MFULENI - NYANGA AND GUGULETU - FROM MFULENI VIA UNNAMED ROAD, THEN ALONG OLD STRAND - CAPE TOWN ROAD TO ITS JUNCTION WITH NATIONAL ROAD N2 AT SWARTKLIP JUNCTION. THEN VIA NATIONAL ROAD N2 AS FAR AS BORCHARDS QUARRY ROAD. THEN ALONG BORCHARDS QUARRY ROAD, NY108, OWEN DRIVE, MILLERS STREET, ZWELITSHA DRIVE, SITHANDATU AVENUE, TERMINUS STREET, NY78, NY1, NY109 TO TERMINUS AT HEIDEVELD STATION. RETURN JOURNEY VIA THE SAME ROUTE. ROUTE D - MFULENI - FAURE - FROM MFULENI VIA UNNAMED ROAD THEN ALONG OLD CAPE TOWN - STRAND ROAD AS FAR AS FAURE. RETURN VIA THE SAME ROUTE. KHAYELITSHA - SOMERSET WEST ****** FROM KHAYELITSHA BUS TERMINUS VIA KHAYELITSHA, LINK ROAD TO SITE C (SITE SERVICE CAMP), THROUGH SITE C TO SWARTKLIP ROAD, RIGHT ONTO KUILS RIVER FREEWAY, ONTO N2 TOWARDS SOMERSET WEST, LEFT R44, RIGHT MAIN ROAD, RIGHT CHURCH STREET TO SOMERSET WEST BUS TERMINUS. RETURN OVER THE REVERSE OF THE ABOUT ROUTE. ATLANTIS ****** A) ATLANTIS - SAXONSEA (INTERNAL) FROM C/O STARKE AND C. UYS VIA C UYS, KERRIA STREET, GARDENIA STREET, OVER CHAREL UYS STREET INTO GARDENIA STREET, GROSVENORE, PALMER, MEERMIN, REYGERSDAL, CHAREL UYS, SAMPSON RIGHT AROUND WESFLEUR, ANNA LANE VIA GROSVENOR TO SAXONSEA TERMINUS AND RETURN. B) ATLANTIS - CNR HEIN AND KLIPFONTEIN ROAD, CAPE TOWN METROPOLITAN AREA ** DEPART SAXONSEA TERMINUS, GROSVENOR, ANNA LANE, BRUTUS, CHAREL UYS, REYGERSDAL, MEERMIN, PALMER AVENUE, GROSVENOR INTO GARDENIA, KERRIA, CHAREL UYS, DASSENBERG DRIVE, WESTCOAST ROAD, BLAAUWBERG (VIA TABLE VIEW SHOPPING CENTRE), KOEBERG ROAD, (VIA KILLARNEY TERMINUS), MONTAGUE DRIVE, BOSMANDAM ROAD, N7, VANGUARD DRIVE, KLIPFONTEIN ROAD, HEINS ROAD, LANSDOWNE ROAD, OTTERY ROAD, LONEDOWN ROAD, STONELANDS ROADS, SURREN ROAD, HANOVER PARK TERMINUS AND RETURN. C) ATLANTIS (WESFLEUR) - MAMRE AND RETURN FROM A.D.E. VIA WILLIAM GOURLAY, CHARLES PIERS, NIEL HARE ROAD, JOHN VAN NIEKERK STREET, CHAREL UYS DRIVE, CHRISTOPHER STARKE, CHAREL UYS DRIVE, OLD MAMRE/DARLING ROAD, MAMRE MAIN ROAD, AROUND TRAFFIC CIRCLE, ENON ROAD, PARADISE ROAD, SILVERSTREAM ROAD, TO CNR. OLD MAMRE/DARLING ROAD AND RETURN. D) ATLANTIS (WESFLEUR) - MALMESBURY AND RETURN FROM A.D.E. VIA WILLIAM GOURLAY, CHARLES PIERS, NIEL HARE ROAD, JOHN VAN NIEKERK STREET, CHAREL UYS, JOHAN VAN NIEKERK STREET, CHRISTOPHER STARKE,

CHAREL UYS, MELKBOS STREET (ATLANTIS INDUSTRIA), KLEIN DASSENBERG DRIVE, Ν7 TOWARDS KALBASKRAAL ROAD, ONTO KALBASKRAAL ROAD, N7, ABBOTSDALE ROAD, DISIA STREET, ACACIA STREET, JAKARANDA STREET, ACRELAAN, FRAISIA STREET, GARDENIA STREET, HIVICUS STREET, LEEUBEKKIE STREET, HANEKOM STREET, GARDENIA STREET, IRIS STREET, JAKARANDA STREET, ZAMIA STRAAT, MALMESBURY TERMINUS AND RETURN. TO AND FROM MITCHELLS PLAIN A) MITCHELLS PLAIN - NYANGA STATION FROM THE TERMINUS IN MITCHELLS PLAIN (TOWN CENTRE), EISLEBEN ROAD OR WELTEVREDEN ROAD, LANSDOWNE ROAD, DUINEFONTEIN ROAD, NYANGA STATION AND RETURN. B) MITCHELLS PLAIN - MANNENBERG TERMINUS MITCHELLS PLAIN TERMINUS (TOWN CENTRE), EISLEBEN ROAD OR WELTEVREDEN ROAD, LANSDOWNE ROAD, VYGEKRAAL STREET, MANENBERG TERMINUS AND RETURN. C) MITCHELLS PLAIN - BLUE WATERS HOLIDAY RESORT FROM TERMINUS IN MITCHELLS PLAIN (TOWN CENTRE), VIA SWARTKLIP ROAD TO THE MUNICIPAL OFFICE IN BLUE WATERS HOLIDAY RESORT AND RETURN. D) MITCHELLS PLAIN - SWARTKLIP INDUSTRIA FROM TERMINUS IN MITCHELLS PLAIN (TOWN CENTRE) VIA MORGENSTER TO THE TERMINUS AT SWARTKLIP INDUSTRIA AREA AND RETURN. E) MITCHELLS PLAIN - CROSSROADS ***** FROM TERMINUS IN MITCHELLS PLAIN (TOWN CENTRE) VIA EISLEBEN ROAD TO TERMINUS IN CROSSROADS AND RETURN. F) MITCHELLS PLAIN TERMINUS - MITCHELLS PLAIN RAILWAY STATION BETWEEN TERMINUS IN MITCHELLS PLAIN (TOWN CENTRE) AND THE RAILWAY STATION IN MITCHELLS PLAIN AND RETURN. G) MITCHELLS PLAIN INTERNAL ROUTE LENTEGEUR STATION BUS TERMINUS, LAVENDER ROAD, MERRYDALE ROAD, SNAPDRAGON ROAD, EISLEBEN ROAD, EROS WAY, MITCHELL AVENUE, MORGENSTER ROAD, WESTGATE MALL, MORGENSTER ROAD, DAGBREEK STREET, PARK ROAD, THE CEDARS, WELTEVREDEN, SPINE ROAD, CARAVELLE ROAD, MERRYDALE ROAD, SPINE ROAD, KATDORING STREET 6TH AVENUE 7TH AVENUE, TOWN CENTRE TERMINUS AND RETURN. H) STRANDFONTEIN - BUCK ROAD TERMINUS FROM STRANDFONTEIN (SUBURB OF MITCHELLS PLAIN) VIA STRANDFONTEIN ROAD, FIFTH AVENUE TO BUCK ROAD TERMINUS AND RETURN. I) STRANDFONTEIN - HANOVER PARK TERMINUS FROM STRANDFONTEIN (SUBURB OF MITCHELLS PLAIN) VIA STRANDFONTEIN ROAD, WETTON CIRCLE, LANSDOWNE ROAD TO HANOVER PARK TERMINUS AND RETURN TO STRANDFONTEIN. J) STRANDFONTEIN - MUIZENBERG FROM STRANDFONTEIN (SUBURB OF MITCHELLS PLAIN) VIA BADEN POWELL DRIVE,

ROYAL ROAD, BEACH ROAD TO ATLANTIC ROAD TERMINUS, MUIZENBERG AND RETURN VIA THE SAME ROUTE. K) MITCHELLS PLAIN - ATHLONE INDUSTRIA FROM MITCHELLS PLAIN (TOWN CENTRE) VIA WELTEVREDEN ROAD, LANSDOWNE ROAD, VANGUARD DRIVE, NEW TURFHALL ROAD, DAVID STREET, NOLL STREET, ANGELA STREET AND CLAUDE STREET TO ATHLONE INDUSTRIA AND RETURN VIA THE SAME ROUTE. THE FOLLOWING CONDITIONS ARE IMPOSED ON THIS OPERATING LICENCE IN RESPECT OF SCHEDULED BUS SERVICES. THE OPERATING LICENCE IS ISSUED FOR A PERIOD OF FIVE YEARS OR UNTIL THE CURRENT INTERIM CONTRACT IS REPLACED BY A NEGOTIATED CONTRACT (ENTERED INTO BETWEEN THE CITY OF CAPE TOWN AND THE GOLDEN ARROW BUS SERVICES) AS CONTEMPLATED IN SECTION 41 OF THE NATIONAL LAND TRANSPORT ACT (ACT 5 OF 2009), WHICHEVER OCCURS FIRST. WHERE THE INTERIM CONTRACT BETWEEN THE PROVINCIAL GOVERNMENT AND THE OPERATING LICENCE HOLDER (INCLUDING ALL ADDENDUMS TO THIS CONTRACT) IS TERMINATED, THE OPERATING LICENCE WILL BE CANCELLED SUMMARILY. WHERE THE INTERIM CONTRACT IS AMENDED SO AS TO CHANGE THE AUTHORITY CONVEYED BY THE OPERATING LICENCE, OR TO EXTEND THE DURATION OF THE CONTRACT, THE PROVINCIAL REGULATORY ENTITY MUST AMEND THE OPERATING LICENCE ACCORDINGLY. THE SERVICE TO WHICH THE OPERATING LICENCE RELATES MUST BE PROVIDED IN ACCORDANCE WITH THE VEHICLE OPERATOR AGREEMENT ENTERED INTO BETWEEN THE PROVINCIAL GOVERNMENT AND THE OPERATING LICENCE HOLDER. CHARTER SERVICE ***** 1.FROM POINTS WITHIN A RADIUS OF 20 KM FROM THE OPERATOR'S PLACE OF BUSINESS AT CHRISTOPHER STARK ROAD, ATLANTIS TO PLACES SITUATED WITHIN AN AREA WITH A RADIUS OF 240 KILOMETRES AND RETURN. 2.FROM POINTS WITHIN A RADIUS OF 67 KM FROM THE OPERATOR'S PLACE OF BUSINESS AT 103 BOFORS CIRCLE, EPPING INDUSTRIA TO PLACES SITUATED WITHIN AN AREA WITH A RADIUS OF 240 KILOMETRES AND RETURN. 3.FROM POINTS WITHIN THE MAGISTERIAL DISTRICTS OF BELLVILLE, CAPE TOWN, SIMONSTOWN, WYNBERG, GOODWOOD, KUILS RIVER AND BRACKENFELL TO PLACES SITUATED WITHIN AN AREA WITH A RADIUS OF 240 KILOMETRES AND RETURN 4. FROM POINTS WITHIN A RADIUS OF 20KM FROM MAMRE TO PLACES SITUATED WITHIN AN AREA WITH A RADIUS OF 240 KILOMETRES AND RETURN. CONVEYANCE BY TENDER OR CONTRACT: ***** CONVEYANCE UNDERTAKEN AS AND WHEN REQUIRED - THE CONVEYANCE BY CONTRACT OR AGREEMENT WITH ANY INDUSTRIAL OR COMMERCIAL CONCERN ON THE FOLLOWING ROUTES: WITHIN THE MAGISTERIAL DISTRICT OF THE CAPE, BELLVILLE, WYNBERG, (A) GOODWOOD, KUILS RIVER AND SIMONSTOWN OF THE EMPLOYEES IN THE EMPLOY OF SUCH CONCERN BETWEEN RESIDENTIAL AREA AND PLACE OF EMPLOYMENT WITHIN THE MAGISTERIAL DISTRICTS OF THE CAPE, BELLVILLE, WYNBERG, GOODWOOD, KUILS RIVER AND SIMONSTOWN ALONG ANY EXISTING BUS ROUTE OPERATED BY THE HOLDER OR ALONG ANY COMBINATION OF SUCH ROUTES WITH A DEVIATION FROM OR TO POINTS SITUATED ON EXISTING BUS ROUTES TO OR FROM POINTS SITUATED WITHIN A

RADIUS

OF 3 KM FROM SUCH ROUTES AND RETURN. TIMETABLE: AS AND WHEN REQUIRED. SCALE OF CHARGES: AS CONTRACTED (B) PERSONS ATTENDING SOCIAL FUNCTIONS OR OTHER PLACES OF AMUSEMENT OR SIGHTSEEING TOURS TO PLACES OF INTEREST OR ATTENDING PICNICS AND SPORTS. FROM ANY PLACE SITUATED NOT MORE THAN 2KM FROM ANY OTHER PLACE SITUATED NOT MORE THAN 2 KM FROM AN EXISTING AUTHORISED ROUTE OF THE HOLDER. (C) PERSONS ATTENDING HOSPITALS OR CLINICS FOR THE PURPOSE OF RECEIVING MEDICAL TREATMENT OR UNDERGOING MEDICAL EXAMINATIONS FROM ANY PLACE SITUATED NOT MORE THAN 2 KM FROM ANY EXISTING AUTHORISED ROUTE OR THE HOLDER TO HOSPITALS OR CLINICS SITUATED NOT MORE THAN 2KM FROM AN EXISTING AUTHORISED ROUTE OF THE HOLDER AND RETURN. GENERIC CONDITIONS IMPOSED ON THIS OPERATING LICENCE IN TERMS OF SECTION 57(5) OF THE NLTA 5/2009: A). THAT THE SERVICE AUTHORIZED BY THE OPERATING LICENCE IS PROVIDED WITH Α VEHICLE THAT IS AT ALL TIMES COMPLIANT WITH THE CONDITIONS OF THE NATIONAL ROAD TRAFFIC ACT (93 OF 1996) AND THE NATIONAL LAND TRANSPORT ACT (ACT 5 OF 2009). B).THAT THE SERVICE AUTHORIZED BY THE OPERATING LICENCES IS AT ALL TIMES PROVIDED IN A MANNER THAT IS SAFE FOR PASSENGERS AND THAT PASSENGERS ARE AТ ALL TIMES TREATED WITH RESPECT AND DIGNITY. C).THAT THE OPERATING LICENCE ONLY BE USED IN RESPECT OF THE VEHICLE SPECIFIED THEREIN. D).THE OPERATOR MUST ENSURE THAT THE DRIVER OF THE VEHICLE SPECIFIED IN THE OPERATING LICENCE IS PROPERLY LICENCED AND HOLD THE REQUIRED PROFESSIONAL DRIVING PERMIT (PRDP). E).THAT THE OPERATOR AND HIS OR HER AUTHORISED EMPLOYEES ALWAYS MAINTAIN GOOD RELATIONS WITH THE GOVERNMENT DEPARTMENTS. F). THE OPERATOR OR HIS OR HER AUTHORISED EMPLOYEES MAY NOT THREATEN OR INTIMIDATE ANY PERSON OR FELLOW OPERATORS. G).WHERE THE OPERATOR OR HIS OR HER AUTHORISED EMPLOYEES IS INVOLVED IN VIOLENT CONFRONTATIONS, THE OPERATING LICENCE WILL BE SUMMARILY CANCELLED USING THE PROVISIONS OF SECTION 79 OF THE NLTA. H).THE OPERATOR AND HIS OR HER AUTHORISED EMPLOYEES MAY NOT DISRUPT ANY GOVERNMENT MEETINGS. I).THE VEHICLE SPECIFIED IN THIS OPERATING LICENCE IS REGISTERED IN THE NAME OF THE OPERATING LICENCE HOLDER J).A DUPLICATE ORIGINAL OPERATING LICENCE MARKED "FOR THE FILE" HAS BEEN ISSUED FOR THE SAME VEHICLE. THE SERIAL NUMBER OF THIS FACE VALUE DOCUMENT IS 3440602. THIS DUPLICATE DOCUMENT MUST BE KEPT IN A SAFE PLACE BY THE OPERATOR (NOT IN THE VEHICLE) AND CANNOT BE USED TO PROVIDE ANY FORM OF PUBLIC TRANSPORT SERVICE. K.WHERE THE ORIGINAL OPERATING LICENCE "MARKED FOR THE VEHICLE" IS LOST OR DAMAGED, THE HOLDER MUST IMMEDIATELY APPLY FOR A DUPLICATE OPERATING LICENCE. THE DUPLICATE ORIGINAL OPERATING LICENCE MARKED "FOR THE FILE" MAY HOWEVER BE USED BY THE OPERATOR DURING COURT CASES TO SHOW THAT THE VEHICLE IS LINKED TO A VALID OPERATING LICENCE.

L).WHERE THE DUPLICATE ORIGINAL OPERATING LICENCE MARKED "FOR THE FILE" ΙS USED TO PROVIDE A PUBLIC TRANSPORT SERVICE WITH A VEHICLE NOT SPECIFIED THEREIN (DIFFERENT REGISTRATION, CHASSIS OR ENGINE NUMBER), THE OPERATING LICENCE WILL BE SUMMARILY WITHDRAWN USING THE PROVISIONS OF SECTION 79 OF THE NATIONAL LAND TRANSPORT ACT (ACT NO.5 OF 2009). IN SUCH CASES, THE OPERATOR WILL HAVE TO SURRENDER BOTH ORIGINAL OPERATING LICENCES AS WELL AS DISTINGUISHING MARKS RELATING TO THE SERVICE. OP.8246966. (2) G.A.B.S. (PTY) LTD ID NO 920123407. (3) DISTRICT: GANYESA. POSTAL ADDRESS: P.O. BOX 1795, CAPE TOWN, 8000. (4) NEW APPLICATION. (5) 1 X 91 PASSENGERS. (6) THE CONVEYANCE OF PERSONS ON A PARTICULAR BUS ROUTE. (7) AUTHORITY: BUS ROUTES: ******** PASSENGERS AND THEIR PERSONAL EFFECTS, LUGGAGE AND PARCELS WITHIN THE MAGISTERIAL DISTRICTS OF THE CAPE, WYNBERG, BELLVILLE, SIMONSTOWN, GOODWOOD AND KUILSRIVER AND PASSENGERS AND THEIR PERSONAL EFFECTS, LUGGAGE AND PARCELS OVER THE FOLLOWING ROUTES CITY - BLOUBERG - MELKBOSSTRAND - FROM RIEBEECK STREET, ADDERLEY STREET, HEERENGRACHT, HERTZOG BOULEVARD, PIROW STREET, NATIONAL ROAD, MARINE DRIVE, PAARDEN ISLAND ROAD, CARLISLE STREET, NEPTUNE STREET, SERVICE ROAD, SECTION STREET, KOEBERG ROAD TO KILLARNEY, THEN BLOUBERG MAIN ROAD, OTTO DU PLESSIS DRIVE, SIR DAVID BAIRD DRIVE, BLOUBERG, THEN ALONG SIR BAIRD DRIVE, OTTO DU PLESSIS DRIVE, 11TH AVENUE (MELKBOSSTRAND), MOSTERT STREET, TO TERMINUS ΙN 6TH AVENUE: RETURNING VIA 6TH AVENUE, OTTO DU PLESSIS DRIVE, THEN SAME ROUTE AS FAR AS HEERENGRACHT, HANS STRIJDOM AVENUE, LONG STREET TO RIEBEECK STREET. SCOTTSDENE (KRAAIFONTEIN) - HOCROFT FARM - DURBANVILLE FROM SCOTTSDENE (KRAAIFONTEIN) ALONG THE OLD PAARL ROAD LEFT INTO AND ALONG THE FISANTEKRAAL - AGTER PAARL ROAD THEN LEFT INTO AND ALONG THE MALMESBURY - DURBANVILLE ROAD TO A TERMINAL POINT IN DURBANVILLE. RETURN VIA THE SAME ROUTE. BELLVILLE STATION - KRAAIFONTEIN - SCOTTSDENE AND DE NOVO FROM BLANCKENBERG STREET AND/OR CHARL MALAN STREET ALONG RAILWAY STREET, WILSHAMER STREET, CHARL MALAN STREET, DURBAN STREET, VOORTREKKER ROAD, OLD PAARL ROAD, AS FAR AS DE NOVO - RETURNING VIA OLD PAARL ROAD, VOORTREKKER ROAD, DURBAN STREET, RAILWAY STREET, BLANCKENBERG STREET AND WILSHAMMER STREET TO CHARL MALAN STREET. BELLVILLE STATION - BLACKHEATH - LAYMORE FARM FROM BELLVILLE STATION, VIA SOUTH STREET, BLANCKENBERG STREET, WILSHAMMER STREET, CHARL MALAN STREET, VOORTREKKER ROAD, STRAND ROAD, STATION ROAD ТО KUILS RIVER STATION, RETURNING TO STRAND ROAD AND CONTINUING AS FAR AS: A. JUNCTION OF WIMBLEDON ROAD, THEN ALONG WIMBLEDON ROAD TO B.M.C. MOTOR COMPANY WORKS, RETURNING VIA SAME ROUTE TO BELLVILLE STATION. B. LAYMORE FARM, RETURNING VIA SAME ROUTE TO BELLVILLE STATION. EERSTE RIVER - KLEINVLEI FROM EERSTE RIVER STATION VIA THE STRAND ROAD THEN ALONG KLEINVLEI STREET AND KEEROM STREET TO A POINT AT THE END OF THE EXISTING KEEROM STREET NEAR ITS INTERSECTION WITH PROTEA AVENUE. RETURN VIA THE SAME ROUTE TO EERSTE RIVER STATION. MOWBRAY - CALTEX REFINERY - POTSDAM ******************************* FROM MOWBRAY VIA DURBAN ROAD, KLIPFONTEIN ROAD, ATHLONE, KLIPFONTEIN ROAD, VANGUARD DRIVE, GUNNERS CIRCLE, VANGUARD DRIVE AND BOUNDARY ROAD AND MALMESBURY NATIONAL ROAD (N7), TO CALTEX (AFRICA) LIMITED REFINERY AND POTSDAM. KILLARNEY - NUCLEAR POWER STATION AT DUINEFONTEIN FROM THE CAMBRIDGE HOTEL, MILNERTON VIA KOEBERG ROAD TO KILLARNEY THEN VTA BLOUBERG MAIN ROAD, OTTO DU PLESSIS DRIVE, SIR DAVID BAIRD DRIVE, BLOUBERG THEN ALONG SIR DAVID BAIRD DRIVE, OTTO DU PLESSIS DRIVE, 11TH AVENUE (MELKBOSSTRAND) MOSTERT STREET AS FAR AS MELKBOSSTRAND TERMINUS IN 6TH AVENUE THEN ALONG THE DUINEFONTEIN ROAD AS FAR AS THE NUCLEAR POWER STATION AT DUINEFONTEIN. RETURN VIA THE SAME ROUTE. HANOVER PARK - FIRGROVE (DIRECT) ************************* FROM FIRGROVE STATION ROAD, INTO VOORTREKKER ROAD PASS FAURE STATION, LEFT INTO THE STELLENBOSCH NATIONAL ROAD, RIGHT INTO OLD STRAND ROAD, LEFT INTO THE KUILS RIVER NATIONAL ROAD, RIGHT INTO THE SWARTKLIP ROAD, OVER THE RAILWAY CROSSING TO CROSSROADS AT PHILIPPI. ALONG LANSDOWNE ROAD INTO HANOVER PARK AVENUE, SURRAN ROAD, STONELANDS ROAD, LONSTON ROAD, TO A TERMINAL POINT IN LANSPORT ROAD, HANOVER PARK TERMINUS. RETURN VIA THE SAME ROUTE. FIRGROVE - HANOVER PARK (VIA COAST ROAD) FROM FIRGROVE STATION VIA OLD STRAND ROAD LEFT INTO AND ALONG STELLENBOSCH ROAD OVER NATIONAL ROAD (N2) BRIDGE INTO THE COASTAL ROAD (BADEN POWELL DRIVE) RIGHT INTO AND ALONG SWARTKLIP ROAD LEFT INTO LANSDOWNE ROAD RIGHT INTO HEIN ROAD LEFT INTO LANSDOWNE ROAD AS FAR AS HANOVER PARK TERMINUS. RETURN VIA THE SAME ROUTE. DASSENBERG - KILLARNEY FROM DASSENBERG - SIDING AND CHATSWORTH ALONG THE LOCAL ROAD TO ITS INTERSECTION WITH CAPE TOWN/MALMESBURY NATIONAL ROAD (N7) ALONG THE NATIONAL ROAD TO ITS INTERSECTION WITHIN THE ROAD LEADING TO POTSDAM. THROUGH POTSDAM TO AN INTERCHANGE POINT AT KILLARNEY. RETURN VIA SAME ROUTE.

KILLARNEY - HANOVER PARK

******** FROM KILLARNEY VIA KOEBERG ROAD, PLATTERKLOOF ROAD, MALMESBURY NATIONAL ROAD (N7), VANGUARD DRIVE, HEIN ROAD AND LANSDOWNE ROAD TO HANOVER PARK TERMINUS. RETURN VIA SAME ROUTE. DASSENBERG SIDING - CAPE TOWN VIA NATIONAL ROAD FROM DASSENBERG SIDING VIA CHATSWORTH AND GROENRIVIER ONTO AND ALONG THE NATIONAL ROAD (N7), KOEBERG ROAD, VOORTREKKER ROAD, ALBERT ROAD, RUSSEL STREET, SIR LOWRY ROAD, PIROW STREET OVER PIROW BRIDGE TO TERMINAL POINT ON THE CAPE TOWN GOLDEN ACRE. RETURN VIA THE SAME ROUTE, SUBJECT TO THE CONDITION THAT ON THE FORWARD JOURNEY TO CAPE TOWN NO PASSENGERS BE PICKED UP ALONG THE NATIONAL ROAD (N7) AND ON THE RETURN JOURNEY FROM CAPE TOWN NO PASSENGERS BE SET DOWN ALONG THE NATIONAL ROAD (N7). MALMESBURY ROUTE DESCRIPTION: ************************ A) MALMESBURY VIA ABBOTSDALE/KILLARNEY - CAPE TOWN DEPART MALMESBURY TERMINUS IN ZAMIA STREET, LEFT JAKARANDA, LEFT UNKNOWN STREET, LEFT IRIS, RIGHT GARDENIA, RIGHT HANEKOM, LEFT LEEUBEKKIE, LEFT HIVICUS, RIGHT GARDENIA, LEFT FRAISIA, LEFT ACRELAAN, RIGHT JAKARANDA, RIGHT ACACIA, LEFT DISIA, RIGHT ABBOTSDALE ROAD, LEFT N7, RIGHT POTSDAM, KOEBERG ROAD, (VIA KILLARNEY) KOEBERG ROAD, RIGHT VOORTREKKER ROAD, RIGHT AROUND SALT RIVER TRAFFIC CIRCLE INTO ALBERT ROAD, NEWMARKET ROAD, STRAND STREET EXT., LEFT BUITEKANT STREET TO CAPE TOWN, GOLDEN ACRE. B) CAPE TOWN - MALOMESBURY VIA KILLARNEY/ABBOTSDALE DEPART FROM CAPE GOLDEN ACRE, TO BUITEKANT STREET RIGHT STRAND STREET EXT, NEWMARKET ROAD, ALBERT ROAD, INTO SALT RIVER TRAFFIC CIRCLE ARUND LEFT VOORTREKKER ROAD, LEFT KOEBERG ROAD (VIA KILLARNEY) KOEBERG ROAD, POTSDAM, LEFT N7 RIGHT ABBOTDALE ROAD, LEFT DISIA, RIGHT ACACIA, LEFT JAKARANDA, LEFT ACRELAAN RIGHT FRAISIA RIGHT GARDENIA LEFT HIVICUS, RIGHT LEEUBEKKIE RIGHT HANEKOM LEFT GARDENIA, LEFT IRIS, RIGHT UNKNOWN STREET, RIGHT JAKARANDA, RIGHT ZAMIA STREET, TO MALMESBURY TERM. C) CAPE TOWN - WESBANK (MALMESBURY) VIA KILLARNEY/ABBOTSDALE DEPART FROM CAPE TOWN TO BUITEKANT STREET RIGHT, RIGHT STRAND STREET EXT., NEWMARKET ROAD, ALBERT ROAD, INTO SALT RIVER TRAFFIC CIRCLE AROUND LEFT VOORTREKKER ROAD, LEFT KOEBERG (VIA KILLARNEY) KOEBERG ROAD, POTSDAM, LEFT N7 RIGHT ABBOTSDALE ROAD, LEFT DISIA, RIGHT ACACIA, LEFT JAKARANDA, LEFT ACRELAAN, RIGHT FRAISIA, RIGHT GARDENIA, LEFT HIVICUS, RIGHT LEEUBEKKIE, RIGHT HANEKOM, LEFT GARDENIA, LEFT IRIS, RIGHT UNKNOWN STREET, RIGHT JAKARANDA, RIGHT ZAMIA STREET, IN VIA MALMESBURY TERM VIA IRIS ROAD, ALPHA, RIGHT MYRTLE ROAD, RIGHT THEN WESTBANK PARKING AREA. D) WESBANK (MALMESBURY) - CAPE TOWN VIA ABBOTSDALE/KILLARNEY DEPART FROM WESBANK PARKING AREA, THEN LEFT MYRTLE ROAD, RIGHT ALPHA, TRTS ROAD VIA MALMESBURY TERMINUS IN ZAMIA STREET, LEFT JAKARANDA, LEFT UNKNOWN STREET, LEFT IRIS, RIGHT GARDENIA, RIGHT HANEKOM, LEFT LEEUBEKKIE, LEFT

HIVICUS, RIGHT GARDENIA, LEFT FRAISIA, LEFT ACRELAAN, RIGHT JAKARANDA, RIGHT ACACIA, LEFT DISIA, RIGHT ABBOTSDALE ROAD, LEFT N7, RIGHT POTSDAM, KOEBERG ROAD, (VIA KILLLARNEY) KOEBERG ROAD, RIGHT VOORTREKKER ROAD, RIGHT AROUND SALT RIVER TRAFFIC CIRCLE INTO ALBERT ROAD, NEWMARKET ROAD, STRAND STREET EXT., LEFT BUITEKANT STREET TO CAPE TOWN GOLDEN ACRE. E) MALMESBURY - A.D.E. VIA ABBOTSDALE/KALBASKRAAL/ATLANTIS IND DEPART MALMESBURY TERMINUS IN ZAMIA STREET, LEFT JAKARANDA, LEFT UNKNOWN STREET, LEFT IRIS, RIGHT GARDENIA, RIGHT HANEKOM, LEFT LEEUBEKKIE, LEFT HIVICUS, RIGHT GARDENIA, LEFT FRAISIA, LEFT ACRELAAN, RIGHT JAKARANDA, RIGHT ACACIA, LEFT DISIA, RIGHT ABBOTSDALE ROAD, LEFT N7, LEFT INTO KALBASKRAAL ROAD, THEN RETURN VIA KALBASKRAAL ROAD TOWARDS N7, THEN TURN LEFT ONTO N7, RIGHT KLEIN DASSENBERG DRIVE, RIGHT MELKBOS (ATLANTIS IND), LEFT CHRISTOPHER STARKE, THEN ACROSS CHAREL UYS INTO CHRISTOPHER STARKE, LEFT JOHN VAN NIEKERK, THEN OVER CHAREL UYS INTO JOHAN VAN NIEKERK, THEN RIGHT NEIL HARE, RIGHT CHARLES PIERS, RIGHT VIA WILLIAM GOURLAY TO A.D.E. F) A.D.E. MALMESBURY VIA ATLANTIS IND/KALBASKRAAL/ABBOTSDALE DEPART FROM A.D.E. TO GOURLAY WILLIAM VIA LEFT CHARLES PIERS, LEFT NEIL HARE, THEN LEFT JOHN VAN NIEKERK, INTO CHAREL UYS, THEN OVER JOHAN VAN NIEKERK, CHRISTOPHER STARKE, INTO CHAREL UYS, THEN CHRISTOPHER STARKE, RIGHT (ATLANTIS IND) MELKBOS LEFT KLEIN DASSENBERG DRIVE, LEFT N7 ONTO TURN RIGHT N7 RIGHT TOWARDS KALBASKRAAL ROAD, VIA THEN RETURN RIGHT ABBOTSDALE ROAD, LEFT DISIA, RIGHT ACACIA, LEFT JAKARANDA, LEFT ACRELAAN, RIGHT FRAISIA, RIGHT GARDENIA, LEFT HIVICUS, RIGHT LEEUBEKKIE RIGHT HANEKOM, LEFT GARDENIA, LEFT IRIS, RIGHT UNKNOWN STREET, JAKARANDA, RIGHT ZAMIA STREET, TO MALMESBURY TERM. G) MALMESBURY VIA ABBOTSDALE/KALBASKRAAL/KILLARNEY - CAPE TOWN DEPART MALMESBURY TERMINUS IN ZAMIA STREET, LEFT JAKARANDA, LEFT UNKNOWN STREET, LEFT IRIS, RIGHT GARDENIA, RIGHT HANEKOM, GARDENIA, RIGHT HANEKOM, LEFT LEEUBEKKIE, LEFT HIVICUS, RIGHT GARDENIA, LEFT FRAISIA, LEFT ACRELAAN, RIGHT JAKARANDA, RIGHT ACACIA, LEFT DISIA, RIGHT ABBOTSDALE ROAD, LEFT Ν7. RIGHT POTSDAM, KOEBERG ROAD, (VIA KILLARNEY) KOEBERG ROAD, RIGHT VOORTREKKER ROAD, RIGHT AROUND SALT RIVER TRAFFIC CIRCLE INTO ALBERT ROAD, NEWMARKET ROAD, STRAND STREET EXT., LEFT BUITEKANT STREET TO CAPE TOWN GOLDEN ACRE. H) CAPE TOWN - MALMESBURY VIA KILLARNEY / KALBASKRAAL / ABBOTSDALE DEPART FROM CAPE TOWN GOLDEN ACRE TO BUITEKANT STREET, RIGHT STRAND STREET, EXT NEWMARKET ROAD, ALBERT ROAD, INTO SALT RIVER TRAFFIC CIRCLE AROUND LEFT VOORTREKKER ROAD, LEFT KOEBERG ROAD, (VIA KILLARNEY) KOEBERG ROAD, POTSDAM LEFT N7 RIGHT ABBOTSDALE ROAD, LEFT DISIA LEFT JARKANDA, RIGHT ACRELAAN, RIGHT FRAISIA, RIGHT GARDENIA LEFT HIVICUS, RIGHT LEEUBEKKIE, RIGHT HANEKOM, LEFT GARDENIA, LEFT IRIS RIGHT UNKNOWN STREET, RIGHT JAKARANDA, RIGHT ZAMIA STREET, TO MALMESBURY TERM. I) MALMESBURY - PHILIDELHIA *****

DEPART MALMESBURY TERMINUS VIA MALMESBURY MAIN ROAD, LEFT OLD MAMRE / DARLING ROAD, LEFT PHILAPDELPHIA ROAD TO PHILADELPHIA TERMINUS. J) PHILADELPHIA - MALMESBURY ****** DEPART FROM RIGHT PHILAPDELPHIA ROAD TO PHILADELPHIA TERMINUS, RIGHT OLD MAMRE/DARLING ROAD, MALMESBURY TERMINUS VIA MALMESBURY MAIN ROAD. K) MALMESBURY - DASSENBERG VIA ABBOTSDALE/KALBASKRAAL DEPART MALMESBURY TERMINUS IN ZAMIA STREET, LEFT JAKARANDA, LEFT UNKNOWN STREET, LEFT IRIS, RIGHT GARDENIA, RIGHT HANEKOM, LEFT LEEUBEKKIE, LEFT HIVICUS, RIGHT GARDENIA, LEFT FRAISIA, LEFT ACRELAAN, RIGHT JAKARANDA, RIGHT ACACIA, LEFT DISIA, RIGHT ABBOTSDALE ROAD, RIGHT N7 LEFT DASSENBERG MAIN ROAD TO DASSENBERG TERMINUS L) DASSENBERG - MALMESBURY ***** DEPART FROM DASSENBERG TERM TO DASSEBERG MAIN ROAD, RIGHT DARLING ROAD/OLD MAMRE INTO MALMESBURY ROAD, VIA MALMESBURY. M) MALMESBURY - DASSENBERG DEPART MALMESBURY TERMINUS VIA MALMESBURY ROAD LEFT INTO OLD MAMRE/DARLING ROAD, LEFT DASSENBERG MAIN ROAD TO DASSENBERG TERMINUS. N) CHATSWORTH VIA DASSENBERG - MALMESBURY DEPART CHATSWORTH TERMINUS IN QUEENS ROAD, LEFT HUDSONSEN ROAD, RIGHT 1ST AVENUE, LEFT MALMESBURY ROAD, RIGHT LINKS, RIGHT MOUNTVIEW ROAD, RIGHT 2ND AVENUE, LEFT ABBOT STREET, RIGHT 5TH AVENUE INTO CHATSWORTH MAIN ROAD, LEFT DASSENBERG MAIN ROAD, LEFT N7, VIA MALMESBURY ROAD TO MALMESBURY TERMINUS. O) MALMESBURY - CHATSWORTH VIA DASSENBERG DEPART FROM MALMESBURY TERMINUS TO MALMESBURY ROAD VIA N7 RIGHT DASSENBERG MAIN ROAD, RIGHT CHARTWORTH MAIN ROAD, INTO 5TH AVENUE, LEFT ABBOT STREET, RIGHT 2ND AVENUE LEFT MOUNTVIEW ROAD LEFT LINKS, LEFT MALMESBURY ROAD, RIGHT 1ST AVENUE, LEFT HUDSONSEN ROAD, RIGHT QUEENS ROAD, IN CHATWORTH TERM. P) DARLING - MALMESBURY DEPART DARLING TERMINUS IN 17TH AVENUE, LEFT DURBAN ROAD, LEFT CALEDON, RIGHT CHURCH STREET, LEFT INTO OLD MAMRE/DARLING STREET, LEFT MALMESBURY ROAD TO TERMINUS. Q) MALMESBURY - DARLING ***** DEPART FROM TERMINUS TO MALMESBURY RIGHT DARLING/OLD MAMRE INTO RIGHT CHURCH STREET LEFT CALEDON, RIGHT DURBAN ROAD, RIGHT 17TH AVENUE DARLING TERMINUS. MALMESBURY - CAPE TOWN ***** NOT MORE THAN 15 RESIDENTS OF MALMESBURY AND KALBASKRAAL AND RESIDENTS OF MALMESBURY, ABBOTSDALE, KALBASKRAAL AND VAN SCHOORSDRIF - EMPLOYED OR AT SCHOOL IN CAPE TOWN AND VICINITY - BETWEEN WESBANK, MALMESBURY AND THE

STATION DECK, CAPE TOWN VIA - THE SAME ROUTE.

ABBOTSDALE - CAPE TOWN ***** FROM MALMESBURY ALONG NATIONAL ROAD, AS FAR AS ROAD LEADING TO ABBOTSDALE. THEN THROUGH ABBOTSDALE AND KALBASKRAAL BACK INTO AND ALONG THE NATIONAL ROAD, TYGERVALLEY ROAD, KOEBERG ROAD, THROUGH MILNERTON AND BROOKLYN INTO MAITLAND THEN VIA VOORTREKKER ROAD, ALBERT ROAD, RUSSEL STREET, SIR LOWRY ROAD AND PIROW STREET, TO TERMINAL POINT ON THE CAPE TOWN STATION DECK. RETURNING VIA THE SAME ROUTE AS FAR AS THE TERMINAL POINT IN ABBOTSDALE, THEN BACK ONTO AND ALONG THE OLD CAPE TOWN/MALMESBURY ROAD INTO MALMESBURY. PHILADELPHIA - CAPE TOWN ***** FROM MALMESBURY ALONG THE OLD MALMESBURY/CAPE TOWN ROAD AS FAR AS THE ROAD LEADING INTO ABBOTSDALE - RETURNING TO MALMESBURY VIA THE SAME ROUTE AND THEN VIA NATIONAL ROAD, THROUGH PHILADELPHIA TO VAN SCHOORSDRIFT, THEN VTA STEELWATER AND KALKFONTEIN, BACK ONTO AND ALONG THE NATIONAL ROAD AND KOEBERG ROAD, THROUGH MILNERTON INTO MAITLAND, THEN VIA VOORTREKKER ROAD, ALBERT ROAD, RUSSEL STREET, SIR LOWRY ROAD AND PIROW STREET TO TERMINAL POINT ON THE CAPE TOWN STATION DECK. RETURNING VIA THE SAME ROUTE AS FAR AS THE TERMINAL POINT IN ABBOTSDALE THEN BACK ONTO AND ALONG THE NATIONAL ROAD INTO MALMESBURY. KALBASKRAAL - CAPE TOWN ***** FROM MALMESBURY ALONG OLD MALMESBURY/CAPE TOWN ROAD INTO ABBOTSDALE THEN RETURNING TO AND ALONG SAME ROAD THROUGH KALBASKRAAL ONTO AND ALONG THE NATIONAL ROAD, TIGERVALLEY ROAD AND KOEBERG ROAD, THROUGH MILNERTON INTO MAITLAND THEN VIA VOORTREKKER ROAD, ALBERT ROAD, RUSSEL STREET, SIR LOWRY ROAD, PIROW STREET TO TERMINAL POINT ON THE CAPE TOWN STATION DECK. RETURNING VIA THE SAME ROUTE. MALMESBURY - CAPE TOWN (NATIONAL ROAD) FROM MALMESBURY ALONG NATIONAL ROAD AND KOEBERG ROAD, THROUGH MILNERTON INTO MAITLAND THEN VIA VOORTREKKER ROAD, ALBERT ROAD, RUSSEL STREET, SIR LOWRY ROAD, PIROW STREET TO TERMINAL POINT ON THE CAPE TOWN STATION DECK. RETURN VIA THE SAME ROUTE. MAMRE - CAPE TOWN (VIA PELLA) -FROM MAMRE VIA MAMRE LOCAL ROAD, DARLING ROAD AND MISSION ROAD TO PELLA, BACK ONTO AND ALONG THE DARLING ROAD AND CAPE TOWN/MALMESBURY NATIONAL ROAD, ALONG NATIONAL ROAD AND KOEBERG ROAD THROUGH POTSDAM, KILLARNEY, MILNERTON AND BROOKLYN ONTO VOORTREKKER ROAD, NEWMARKET STREET, RUSSEL STREET, SIR LOWRY ROAD, PIROW STREET, OVER PIROW BRIDGE TO TERMINAL POINT ON CAPE TOWN STATION DECK. RETURN VIA THE SAME ROUTE. MAMRE - CAPE TOWN VIA PELLA, PAARL/CAPE TOWN AND MALMESBURY/CAPE TOWN NATIONAL ROAD: * * FROM MAMRE VIA LOCAL ROAD, DARLING ROAD AND MISSION ROAD INTO PELLA, THEN VIA DARLING ROAD, MALMESBURY/CAPE TOWN NATIONAL ROAD, PAARL/CAPE TOWN NATIONAL ROAD, KOEBERG ROAD, VOORTREKKER ROAD, ALBERT ROAD, NEWMARKET STREET, RUSSEL STREET, SIR LOWRY ROAD, PIROW STREET OVER PIROW BRIDGE TO

CAPE TOWN STATION DECK. RETURN VIA THE SAME ROUTE. MAMRE - CAPE TOWN (VIA MELKBOSSTRAND) FROM MAMRE VIA MAMRE LOCAL ROAD AND DARLING ROAD TO ITS INTERSECTION WITH CAPE TOWN/DARLING ROAD, ALONG MELKBOSSTRAND/DARLING ROAD TO MELKBOSSTRAND, THEN ALONG THE COAST ROAD TO BLOUBERGSTRAND, THEN VIA KILLARNEY, MILNERTON AND BROOKLYN ONTO VOORTREKKER ROAD AT MAITLAND, CONTINUING ALONG VOORTREKKER ROAD, ALBERT ROAD, NEWMARKET STREET, RUSSEL STREET, SIR LOWRY ROAD, PIROW STREET OVER PIROW BRIDGE TO TERMINAL POINT ON THE CAPE TOWN STATION DECK. RETURN VIA THE SAME ROUTE. MAMRE - CAPE TOWN (VIA DASSENBERG, CHATSWORTH AND ADDERLEY ROAD) ***** FROM MAMRE VIA SAXONWORLD, CHATSWORTH AND DASSENBERG ONTO NATIONAL ROAD, THEN VIA PHILADELPHIA, ADDERLEY ROAD, DURBANVILLE, BELLVILLE, VOORTREKKER ROAD, ALBERT ROAD, NEWMARKET STREET, RUSSEL STREET, SIR LOWRY ROAD, PIROW STREET OVER PIROW BRIDGE TO TERMINAL POINT ON THE CAPE TOWN STATION DECK. RETURN VIA THE SAME ROUTE. DARLING - MAMRE - CAPE TOWN (VIA PAARDEN EILAND) FROM TERMINAL POINT AT THE ENTRANCE TO THE TOWNSHIP AT DARLING, THROUGH MAMRE ALONG DARLING ROAD TO ITS JUNCTION WITH THE MALMESBURY/CAPE TOWN NATIONAL ROAD, THEN VIA POTSDAM, KILLARNEY, MILNERTON, KOEBERG ROAD, WYATT STREET (PAARDEN EILAND) SECTION STREET, MARINE DRIVE, TABLE BAY BOULEVARD (WOODSTOCK), LOWER CHURCH STREET, NEW MARKET STREET, RUSSEL STREET, SIR LOWRY ROAD, PIROW STREET, PIROW BRIDGE TO TERMINAL POINT ON CAPE TOWN STATION DECK. RETURN VIA THE SAME ROUTE. NYANGA/GUGULETU TO CALTEX REFINERY/POTSDAM FROM NYANGA TERMINUS VIA GUGULETU AND ROADS NY6 AND NY1 TO KLIPFONTEIN ROAD THEN VIA: (A) VANGUARD DRIVE (AND LANGA) AND GUNNERS CIRCLE; AND/OR (B) NYANGA WEST ROAD, BOUNDARY ROAD, VANGUARD DRIVE, MALMESBURY NATIONAL ROAD TO CALTEX (AFRICA) LIMITED REFINERY AND POTSDAM AND RETURN VIA THE SAME ROUTE. MFULENI TO KUILS RIVER STATION VIA BLACKHEATH STATION: ROUTE A:- FROM MFULENI TOWNSHIP VIA UNNAMED ACCESS ROAD. FROM TOWNSHIP, UNNAMED ROAD, UNNAMED ROAD, UNNAMED ROAD, UNNAMED ROAD, UNNAMED ROAD, UNNAMED ROAD, MAIN ROAD, CAMPAGNE STREET, FABRIEK STREET, UNNAMED ROAD, SAMMY ROAD, STATION ROAD. RETURN VIA THE SAME ROUTE. ROUTE B - MFULENI TO KUILS RIVER STATION VIA NOOIENSFONTEIN ROAD - FROM MFULENI TOWNSHIPS VIA UNNAMED ROAD. FROM TOWNSHIPS, UNNAMED ROAD, NOOIENSFONTEIN ROAD, RAILWAY BRIDGE, DE KUILERN STREET, MURRAY STREET, UNNAMED ROAD, SAMMY ROAD, STATION ROAD. RETURN VIA THE SAME ROUTE. ROUTE C: - MFULENI - NYANGA AND GUGULETU - FROM MFULENI VIA UNNAMED ROAD, THEN ALONG OLD STRAND - CAPE TOWN ROAD TO ITS JUNCTION WITH NATIONAL ROAD N2 AT SWARTKLIP JUNCTION. THEN VIA NATIONAL ROAD N2 AS FAR AS BORCHARDS QUARRY ROAD. THEN ALONG BORCHARDS QUARRY ROAD, NY108, OWEN DRIVE, MILLERS STREET, ZWELITSHA DRIVE, SITHANDATU AVENUE, TERMINUS STREET, NY78, NY1, NY109 TO TERMINUS AT HEIDEVELD STATION. RETURN JOURNEY VIA THE SAME ROUTE. ROUTE D - MFULENI - FAURE - FROM MFULENI VIA UNNAMED ROAD THEN ALONG OLD CAPE TOWN - STRAND ROAD AS FAR AS FAURE. RETURN VIA THE SAME ROUTE. KHAYELITSHA - SOMERSET WEST FROM KHAYELITSHA BUS TERMINUS VIA KHAYELITSHA, LINK ROAD TO SITE C (SITE

SERVICE CAMP), THROUGH SITE C TO SWARTKLIP ROAD, RIGHT ONTO KUILS RIVER FREEWAY, ONTO N2 TOWARDS SOMERSET WEST, LEFT R44, RIGHT MAIN ROAD, RIGHT CHURCH STREET TO SOMERSET WEST BUS TERMINUS. RETURN OVER THE REVERSE OF THE ABOUT ROUTE. ATLANTIS ****** A) ATLANTIS - SAXONSEA (INTERNAL) FROM C/O STARKE AND C. UYS VIA C UYS, KERRIA STREET, GARDENIA STREET, OVER CHAREL UYS STREET INTO GARDENIA STREET, GROSVENORE, PALMER, MEERMIN, REYGERSDAL, CHAREL UYS, SAMPSON RIGHT AROUND WESFLEUR, ANNA LANE VIA GROSVENOR TO SAXONSEA TERMINUS AND RETURN. B) ATLANTIS - CNR HEIN AND KLIPFONTEIN ROAD, CAPE TOWN METROPOLITAN AREA ** DEPART SAXONSEA TERMINUS, GROSVENOR, ANNA LANE, BRUTUS, CHAREL UYS, REYGERSDAL, MEERMIN, PALMER AVENUE, GROSVENOR INTO GARDENIA, KERRIA, CHAREL UYS, DASSENBERG DRIVE, WESTCOAST ROAD, BLAAUWBERG (VIA TABLE VIEW SHOPPING CENTRE), KOEBERG ROAD, (VIA KILLARNEY TERMINUS), MONTAGUE DRIVE, BOSMANDAM ROAD, N7, VANGUARD DRIVE, KLIPFONTEIN ROAD, HEINS ROAD, LANSDOWNE ROAD, OTTERY ROAD, LONEDOWN ROAD, STONELANDS ROADS, SURREN ROAD, HANOVER PARK TERMINUS AND RETURN. C) ATLANTIS (WESFLEUR) - MAMRE AND RETURN FROM A.D.E. VIA WILLIAM GOURLAY, CHARLES PIERS, NIEL HARE ROAD, JOHN VAN NIEKERK STREET, CHAREL UYS DRIVE, CHRISTOPHER STARKE, CHAREL UYS DRIVE, OLD MAMRE/DARLING ROAD, MAMRE MAIN ROAD, AROUND TRAFFIC CIRCLE, ENON ROAD, PARADISE ROAD, SILVERSTREAM ROAD, TO CNR. OLD MAMRE/DARLING ROAD AND RETURN. D) ATLANTIS (WESFLEUR) - MALMESBURY AND RETURN FROM A.D.E. VIA WILLIAM GOURLAY, CHARLES PIERS, NIEL HARE ROAD, JOHN VAN NIEKERK STREET, CHAREL UYS, JOHAN VAN NIEKERK STREET, CHRISTOPHER STARKE, CHAREL UYS, MELKBOS STREET (ATLANTIS INDUSTRIA), KLEIN DASSENBERG DRIVE, Ν7 TOWARDS KALBASKRAAL ROAD, ONTO KALBASKRAAL ROAD, N7, ABBOTSDALE ROAD, DISIA STREET, ACACIA STREET, JAKARANDA STREET, ACRELAAN, FRAISIA STREET, GARDENIA STREET, HIVICUS STREET, LEEUBEKKIE STREET, HANEKOM STREET, GARDENIA STREET, IRIS STREET, JAKARANDA STREET, ZAMIA STRAAT, MALMESBURY TERMINUS AND RETURN. TO AND FROM MITCHELLS PLAIN A) MITCHELLS PLAIN - NYANGA STATION FROM THE TERMINUS IN MITCHELLS PLAIN (TOWN CENTRE), EISLEBEN ROAD OR WELTEVREDEN ROAD, LANSDOWNE ROAD, DUINEFONTEIN ROAD, NYANGA STATION AND RETURN. B) MITCHELLS PLAIN - MANNENBERG TERMINUS

MITCHELLS PLAIN TERMINUS (TOWN CENTRE), EISLEBEN ROAD OR WELTEVREDEN ROAD, LANSDOWNE ROAD, VYGEKRAAL STREET, MANENBERG TERMINUS AND RETURN. C) MITCHELLS PLAIN - BLUE WATERS HOLIDAY RESORT FROM TERMINUS IN MITCHELLS PLAIN (TOWN CENTRE), VIA SWARTKLIP ROAD TO THE MUNICIPAL OFFICE IN BLUE WATERS HOLIDAY RESORT AND RETURN. D) MITCHELLS PLAIN - SWARTKLIP INDUSTRIA FROM TERMINUS IN MITCHELLS PLAIN (TOWN CENTRE) VIA MORGENSTER TO THE TERMINUS AT SWARTKLIP INDUSTRIA AREA AND RETURN. E) MITCHELLS PLAIN - CROSSROADS FROM TERMINUS IN MITCHELLS PLAIN (TOWN CENTRE) VIA EISLEBEN ROAD TO TERMINUS IN CROSSROADS AND RETURN. F) MITCHELLS PLAIN TERMINUS - MITCHELLS PLAIN RAILWAY STATION * * * * * * * * * * * * * * BETWEEN TERMINUS IN MITCHELLS PLAIN (TOWN CENTRE) AND THE RAILWAY STATION IN MITCHELLS PLAIN AND RETURN. G) MITCHELLS PLAIN INTERNAL ROUTE LENTEGEUR STATION BUS TERMINUS, LAVENDER ROAD, MERRYDALE ROAD, SNAPDRAGON ROAD, EISLEBEN ROAD, EROS WAY, MITCHELL AVENUE, MORGENSTER ROAD, WESTGATE MALL, MORGENSTER ROAD, DAGBREEK STREET, PARK ROAD, THE CEDARS, WELTEVREDEN, SPINE ROAD, CARAVELLE ROAD, MERRYDALE ROAD, SPINE ROAD, KATDORING STREET 6TH AVENUE 7TH AVENUE, TOWN CENTRE TERMINUS AND RETURN. H) STRANDFONTEIN - BUCK ROAD TERMINUS FROM STRANDFONTEIN (SUBURB OF MITCHELLS PLAIN) VIA STRANDFONTEIN ROAD, FIFTH AVENUE TO BUCK ROAD TERMINUS AND RETURN. I) STRANDFONTEIN - HANOVER PARK TERMINUS FROM STRANDFONTEIN (SUBURB OF MITCHELLS PLAIN) VIA STRANDFONTEIN ROAD, WETTON CIRCLE, LANSDOWNE ROAD TO HANOVER PARK TERMINUS AND RETURN TO STRANDFONTEIN. J) STRANDFONTEIN - MUIZENBERG FROM STRANDFONTEIN (SUBURB OF MITCHELLS PLAIN) VIA BADEN POWELL DRIVE, ROYAL ROAD, BEACH ROAD TO ATLANTIC ROAD TERMINUS, MUIZENBERG AND RETURN VIA THE SAME ROUTE. K) MITCHELLS PLAIN - ATHLONE INDUSTRIA ***** FROM MITCHELLS PLAIN (TOWN CENTRE) VIA WELTEVREDEN ROAD, LANSDOWNE ROAD, VANGUARD DRIVE, NEW TURFHALL ROAD, DAVID STREET, NOLL STREET, ANGELA STREET AND CLAUDE STREET TO ATHLONE INDUSTRIA AND RETURN VIA THE SAME ROUTE. THE FOLLOWING CONDITIONS ARE IMPOSED ON THIS OPERATING LICENCE IN RESPECT OF SCHEDULED BUS SERVICES. THE OPERATING LICENCE IS ISSUED FOR A PERIOD OF FIVE YEARS OR UNTIL THE CURRENT INTERIM CONTRACT IS REPLACED BY A NEGOTIATED CONTRACT (ENTERED INTO BETWEEN THE CITY OF CAPE TOWN AND THE GOLDEN ARROW BUS SERVICES) AS CONTEMPLATED IN SECTION 41 OF THE NATIONAL LAND TRANSPORT ACT (ACT 5 OF 2009), WHICHEVER OCCURS FIRST. WHERE THE INTERIM CONTRACT BETWEEN THE PROVINCIAL GOVERNMENT AND THE OPERATING LICENCE HOLDER (INCLUDING ALL ADDENDUMS TO THIS CONTRACT) IS

TERMINATED, THE OPERATING LICENCE WILL BE CANCELLED SUMMARILY. WHERE THE INTERIM CONTRACT IS AMENDED SO AS TO CHANGE THE AUTHORITY CONVEYED BY THE OPERATING LICENCE, OR TO EXTEND THE DURATION OF THE CONTRACT, THE PROVINCIAL REGULATORY ENTITY MUST AMEND THE OPERATING LICENCE ACCORDINGLY. THE SERVICE TO WHICH THE OPERATING LICENCE RELATES MUST BE PROVIDED IN ACCORDANCE WITH THE VEHICLE OPERATOR AGREEMENT ENTERED INTO BETWEEN THE PROVINCIAL GOVERNMENT AND THE OPERATING LICENCE HOLDER. CHARTER SERVICE ***** 1.FROM POINTS WITHIN A RADIUS OF 20 KM FROM THE OPERATOR'S PLACE OF BUSINESS AT CHRISTOPHER STARK ROAD, ATLANTIS TO PLACES SITUATED WITHIN AN AREA WITH A RADIUS OF 240 KILOMETRES AND RETURN. 2.FROM POINTS WITHIN A RADIUS OF 67 KM FROM THE OPERATOR'S PLACE OF BUSINESS AT 103 BOFORS CIRCLE, EPPING INDUSTRIA TO PLACES SITUATED WITHIN AN AREA WITH A RADIUS OF 240 KILOMETRES AND RETURN. 3. FROM POINTS WITHIN THE MAGISTERIAL DISTRICTS OF BELLVILLE, CAPE TOWN, SIMONSTOWN, WYNBERG, GOODWOOD, KUILS RIVER AND BRACKENFELL TO PLACES SITUATED WITHIN AN AREA WITH A RADIUS OF 240 KILOMETRES AND RETURN 4.FROM POINTS WITHIN A RADIUS OF 20KM FROM MAMRE TO PLACES SITUATED WITHIN AN AREA WITH A RADIUS OF 240 KILOMETRES AND RETURN. CONVEYANCE BY TENDER OR CONTRACT: CONVEYANCE UNDERTAKEN AS AND WHEN REQUIRED - THE CONVEYANCE BY CONTRACT OR AGREEMENT WITH ANY INDUSTRIAL OR COMMERCIAL CONCERN ON THE FOLLOWING ROUTES: (A) WITHIN THE MAGISTERIAL DISTRICT OF THE CAPE, BELLVILLE, WYNBERG, GOODWOOD, KUILS RIVER AND SIMONSTOWN OF THE EMPLOYEES IN THE EMPLOY OF SUCH CONCERN BETWEEN RESIDENTIAL AREA AND PLACE OF EMPLOYMENT WITHIN THE MAGISTERIAL DISTRICTS OF THE CAPE, BELLVILLE, WYNBERG, GOODWOOD, KUILS RIVER AND SIMONSTOWN ALONG ANY EXISTING BUS ROUTE OPERATED BY THE HOLDER OR ALONG ANY COMBINATION OF SUCH ROUTES WITH A DEVIATION FROM OR TO POINTS SITUATED ON EXISTING BUS ROUTES TO OR FROM POINTS SITUATED WITHIN A RADIUS OF 3 KM FROM SUCH ROUTES AND RETURN. TIMETABLE: AS AND WHEN REQUIRED. SCALE OF CHARGES: AS CONTRACTED (B) PERSONS ATTENDING SOCIAL FUNCTIONS OR OTHER PLACES OF AMUSEMENT OR SIGHTSEEING TOURS TO PLACES OF INTEREST OR ATTENDING PICNICS AND SPORTS. FROM ANY PLACE SITUATED NOT MORE THAN 2KM FROM ANY OTHER PLACE SITUATED NOT MORE THAN 2 KM FROM AN EXISTING AUTHORISED ROUTE OF THE HOLDER. (C) PERSONS ATTENDING HOSPITALS OR CLINICS FOR THE PURPOSE OF RECEIVING MEDICAL TREATMENT OR UNDERGOING MEDICAL EXAMINATIONS FROM ANY PLACE SITUATED NOT MORE THAN 2 KM FROM ANY EXISTING AUTHORISED ROUTE OR THE HOLDER TO HOSPITALS OR CLINICS SITUATED NOT MORE THAN 2KM FROM AN EXISTING AUTHORISED ROUTE OF THE HOLDER AND RETURN. GENERIC CONDITIONS IMPOSED ON THIS OPERATING LICENCE IN TERMS OF SECTION 57(5) OF THE NLTA 5/2009: A).THAT THE SERVICE AUTHORIZED BY THE OPERATING LICENCE IS PROVIDED WITH Α

VEHICLE THAT IS AT ALL TIMES COMPLIANT WITH THE CONDITIONS OF THE NATIONAL. ROAD TRAFFIC ACT (93 OF 1996) AND THE NATIONAL LAND TRANSPORT ACT (ACT 5 OF 2009). B).THAT THE SERVICE AUTHORIZED BY THE OPERATING LICENCES IS AT ALL TIMES PROVIDED IN A MANNER THAT IS SAFE FOR PASSENGERS AND THAT PASSENGERS ARE AT ALL TIMES TREATED WITH RESPECT AND DIGNITY. C).THAT THE OPERATING LICENCE ONLY BE USED IN RESPECT OF THE VEHICLE SPECIFIED THEREIN. D).THE OPERATOR MUST ENSURE THAT THE DRIVER OF THE VEHICLE SPECIFIED IN THE OPERATING LICENCE IS PROPERLY LICENCED AND HOLD THE REOUIRED PROFESSIONAL DRIVING PERMIT (PRDP). E). THAT THE OPERATOR AND HIS OR HER AUTHORISED EMPLOYEES ALWAYS MAINTAIN GOOD RELATIONS WITH THE GOVERNMENT DEPARTMENTS. F). THE OPERATOR OR HIS OR HER AUTHORISED EMPLOYEES MAY NOT THREATEN OR INTIMIDATE ANY PERSON OR FELLOW OPERATORS. G).WHERE THE OPERATOR OR HIS OR HER AUTHORISED EMPLOYEES IS INVOLVED IN VIOLENT CONFRONTATIONS, THE OPERATING LICENCE WILL BE SUMMARILY CANCELLED USING THE PROVISIONS OF SECTION 79 OF THE NLTA. H).THE OPERATOR AND HIS OR HER AUTHORISED EMPLOYEES MAY NOT DISRUPT ANY GOVERNMENT MEETINGS. I).THE VEHICLE SPECIFIED IN THIS OPERATING LICENCE IS REGISTERED IN THE NAME OF THE OPERATING LICENCE HOLDER J).A DUPLICATE ORIGINAL OPERATING LICENCE MARKED "FOR THE FILE" HAS BEEN ISSUED FOR THE SAME VEHICLE. THE SERIAL NUMBER OF THIS FACE VALUE DOCUMENT IS 3440602. THIS DUPLICATE DOCUMENT MUST BE KEPT IN A SAFE PLACE BY THE OPERATOR (NOT IN THE VEHICLE) AND CANNOT BE USED TO PROVIDE ANY FORM OF PUBLIC TRANSPORT SERVICE. K.WHERE THE ORIGINAL OPERATING LICENCE "MARKED FOR THE VEHICLE" IS LOST OR DAMAGED, THE HOLDER MUST IMMEDIATELY APPLY FOR A DUPLICATE OPERATING LICENCE. THE DUPLICATE ORIGINAL OPERATING LICENCE MARKED "FOR THE FILE" MAY HOWEVER BE USED BY THE OPERATOR DURING COURT CASES TO SHOW THAT THE VEHICLE IS LINKED TO A VALID OPERATING LICENCE. L).WHERE THE DUPLICATE ORIGINAL OPERATING LICENCE MARKED "FOR THE FILE" TS USED TO PROVIDE A PUBLIC TRANSPORT SERVICE WITH A VEHICLE NOT SPECIFIED THEREIN (DIFFERENT REGISTRATION, CHASSIS OR ENGINE NUMBER), THE OPERATING LICENCE WILL BE SUMMARILY WITHDRAWN USING THE PROVISIONS OF SECTION 79 OF THE NATIONAL LAND TRANSPORT ACT (ACT NO.5 OF 2009). IN SUCH CASES, THE OPERATOR WILL HAVE TO SURRENDER BOTH ORIGINAL OPERATING LICENCES AS WELL AS DISTINGUISHING MARKS RELATING TO THE SERVICE. OP.8246968. (2) G.A.B.S. (PTY) LTD ID NO 920123407. (3) DISTRICT: GANYESA. POSTAL ADDRESS: P.O. BOX 1795, CAPE TOWN, 8000. (4) NEW APPLICATION. (5) 1 X 91 PASSENGERS. (6) THE CONVEYANCE OF PERSONS ON A PARTICULAR BUS ROUTE. (7) AUTHORITY: BUS ROUTES: ******* PASSENGERS AND THEIR PERSONAL EFFECTS, LUGGAGE AND PARCELS WITHIN THE MAGISTERIAL DISTRICTS OF THE CAPE, WYNBERG, BELLVILLE, SIMONSTOWN, GOODWOOD

AND KUILSRIVER AND PASSENGERS AND THEIR PERSONAL EFFECTS, LUGGAGE AND

PARCELS OVER THE FOLLOWING ROUTES CITY - BLOUBERG - MELKBOSSTRAND - FROM RIEBEECK STREET, ADDERLEY STREET, HEERENGRACHT, HERTZOG BOULEVARD, PIROW STREET, NATIONAL ROAD, MARINE DRIVE, PAARDEN ISLAND ROAD, CARLISLE STREET, NEPTUNE STREET, SERVICE ROAD, SECTION STREET, KOEBERG ROAD TO KILLARNEY, THEN BLOUBERG MAIN ROAD, OTTO DU PLESSIS DRIVE, SIR DAVID BAIRD DRIVE, BLOUBERG, THEN ALONG SIR BAIRD DRIVE, OTTO DU PLESSIS DRIVE, 11TH AVENUE (MELKBOSSTRAND), MOSTERT STREET, TO TERMINUS ΙN 6TH AVENUE: RETURNING VIA 6TH AVENUE, OTTO DU PLESSIS DRIVE, THEN SAME ROUTE AS FAR AS HEERENGRACHT, HANS STRIJDOM AVENUE, LONG STREET TO RIEBEECK STREET. SCOTTSDENE (KRAAIFONTEIN) - HOCROFT FARM - DURBANVILLE ***** FROM SCOTTSDENE (KRAAIFONTEIN) ALONG THE OLD PAARL ROAD LEFT INTO AND ALONG THE FISANTEKRAAL - AGTER PAARL ROAD THEN LEFT INTO AND ALONG THE MALMESBURY - DURBANVILLE ROAD TO A TERMINAL POINT IN DURBANVILLE. RETURN VIA THE SAME ROUTE. BELLVILLE STATION - KRAAIFONTEIN - SCOTTSDENE AND DE NOVO FROM BLANCKENBERG STREET AND/OR CHARL MALAN STREET ALONG RAILWAY STREET, WILSHAMER STREET, CHARL MALAN STREET, DURBAN STREET, VOORTREKKER ROAD, OLD PAARL ROAD, AS FAR AS DE NOVO - RETURNING VIA OLD PAARL ROAD, VOORTREKKER ROAD, DURBAN STREET, RAILWAY STREET, BLANCKENBERG STREET AND WILSHAMMER STREET TO CHARL MALAN STREET. BELLVILLE STATION - BLACKHEATH - LAYMORE FARM FROM BELLVILLE STATION, VIA SOUTH STREET, BLANCKENBERG STREET, WILSHAMMER STREET, CHARL MALAN STREET, VOORTREKKER ROAD, STRAND ROAD, STATION ROAD TO KUILS RIVER STATION, RETURNING TO STRAND ROAD AND CONTINUING AS FAR AS: A. JUNCTION OF WIMBLEDON ROAD, THEN ALONG WIMBLEDON ROAD TO B.M.C. MOTOR COMPANY WORKS, RETURNING VIA SAME ROUTE TO BELLVILLE STATION. B. LAYMORE FARM, RETURNING VIA SAME ROUTE TO BELLVILLE STATION. EERSTE RIVER - KLEINVLEI FROM EERSTE RIVER STATION VIA THE STRAND ROAD THEN ALONG KLEINVLEI STREET AND KEEROM STREET TO A POINT AT THE END OF THE EXISTING KEEROM STREET NEAR ITS INTERSECTION WITH PROTEA AVENUE. RETURN VIA THE SAME ROUTE TO EERSTE RIVER STATION. MOWBRAY - CALTEX REFINERY - POTSDAM FROM MOWBRAY VIA DURBAN ROAD, KLIPFONTEIN ROAD, ATHLONE, KLIPFONTEIN ROAD, VANGUARD DRIVE, GUNNERS CIRCLE, VANGUARD DRIVE AND BOUNDARY ROAD AND MALMESBURY NATIONAL ROAD (N7), TO CALTEX (AFRICA) LIMITED REFINERY AND POTSDAM. KILLARNEY - NUCLEAR POWER STATION AT DUINEFONTEIN

FROM THE CAMBRIDGE HOTEL, MILNERTON VIA KOEBERG ROAD TO KILLARNEY THEN VIA BLOUBERG MAIN ROAD, OTTO DU PLESSIS DRIVE, SIR DAVID BAIRD DRIVE, BLOUBERG THEN ALONG SIR DAVID BAIRD DRIVE, OTTO DU PLESSIS DRIVE, 11TH AVENUE (MELKBOSSTRAND) MOSTERT STREET AS FAR AS MELKBOSSTRAND TERMINUS IN 6TH AVENUE THEN ALONG THE DUINEFONTEIN ROAD AS FAR AS THE NUCLEAR POWER STATION AT DUINEFONTEIN. RETURN VIA THE SAME ROUTE. HANOVER PARK - FIRGROVE (DIRECT) ***** FROM FIRGROVE STATION ROAD, INTO VOORTREKKER ROAD PASS FAURE STATION, LEFT INTO THE STELLENBOSCH NATIONAL ROAD, RIGHT INTO OLD STRAND ROAD, LEFT TNTO THE KUILS RIVER NATIONAL ROAD, RIGHT INTO THE SWARTKLIP ROAD, OVER THE RAILWAY CROSSING TO CROSSROADS AT PHILIPPI. ALONG LANSDOWNE ROAD INTO HANOVER PARK AVENUE, SURRAN ROAD, STONELANDS ROAD, LONSTON ROAD, TO A TERMINAL POINT IN LANSPORT ROAD, HANOVER PARK TERMINUS. RETURN VIA THE SAME ROUTE. FIRGROVE - HANOVER PARK (VIA COAST ROAD) FROM FIRGROVE STATION VIA OLD STRAND ROAD LEFT INTO AND ALONG STELLENBOSCH ROAD OVER NATIONAL ROAD (N2) BRIDGE INTO THE COASTAL ROAD (BADEN POWELL DRIVE) RIGHT INTO AND ALONG SWARTKLIP ROAD LEFT INTO LANSDOWNE ROAD RIGHT INTO HEIN ROAD LEFT INTO LANSDOWNE ROAD AS FAR AS HANOVER PARK TERMINUS. RETURN VIA THE SAME ROUTE. DASSENBERG - KILLARNEY *************** FROM DASSENBERG - SIDING AND CHATSWORTH ALONG THE LOCAL ROAD TO ITS INTERSECTION WITH CAPE TOWN/MALMESBURY NATIONAL ROAD (N7) ALONG THE NATIONAL ROAD TO ITS INTERSECTION WITHIN THE ROAD LEADING TO POTSDAM. THROUGH POTSDAM TO AN INTERCHANGE POINT AT KILLARNEY. RETURN VIA SAME ROUTE . KILLARNEY - HANOVER PARK ***** FROM KILLARNEY VIA KOEBERG ROAD, PLATTERKLOOF ROAD, MALMESBURY NATIONAL ROAD (N7), VANGUARD DRIVE, HEIN ROAD AND LANSDOWNE ROAD TO HANOVER PARK TERMINUS. RETURN VIA SAME ROUTE. DASSENBERG SIDING - CAPE TOWN VIA NATIONAL ROAD FROM DASSENBERG SIDING VIA CHATSWORTH AND GROENRIVIER ONTO AND ALONG THE NATIONAL ROAD (N7), KOEBERG ROAD, VOORTREKKER ROAD, ALBERT ROAD, RUSSEL STREET, SIR LOWRY ROAD, PIROW STREET OVER PIROW BRIDGE TO TERMINAL POINT ON THE CAPE TOWN GOLDEN ACRE. RETURN VIA THE SAME ROUTE, SUBJECT TO THE CONDITION THAT ON THE FORWARD JOURNEY TO CAPE TOWN NO PASSENGERS BE PICKED UP ALONG THE NATIONAL ROAD (N7) AND ON THE RETURN JOURNEY FROM CAPE TOWN NO PASSENGERS BE SET DOWN ALONG THE NATIONAL ROAD (N7). MALMESBURY ROUTE DESCRIPTION: ************************ A) MALMESBURY VIA ABBOTSDALE/KILLARNEY - CAPE TOWN

DEPART MALMESBURY TERMINUS IN ZAMIA STREET, LEFT JAKARANDA, LEFT UNKNOWN

STREET, LEFT IRIS, RIGHT GARDENIA, RIGHT HANEKOM, LEFT LEEUBEKKIE, LEFT HIVICUS, RIGHT GARDENIA, LEFT FRAISIA, LEFT ACRELAAN, RIGHT JAKARANDA, RIGHT ACACIA, LEFT DISIA, RIGHT ABBOTSDALE ROAD, LEFT N7, RIGHT POTSDAM, KOEBERG ROAD, (VIA KILLARNEY) KOEBERG ROAD, RIGHT VOORTREKKER ROAD, RIGHT AROUND SALT RIVER TRAFFIC CIRCLE INTO ALBERT ROAD, NEWMARKET ROAD, STRAND STREET EXT., LEFT BUITEKANT STREET TO CAPE TOWN, GOLDEN ACRE. B) CAPE TOWN - MALOMESBURY VIA KILLARNEY/ABBOTSDALE DEPART FROM CAPE GOLDEN ACRE, TO BUITEKANT STREET RIGHT STRAND STREET EXT. NEWMARKET ROAD, ALBERT ROAD, INTO SALT RIVER TRAFFIC CIRCLE ARUND LEFT VOORTREKKER ROAD, LEFT KOEBERG ROAD (VIA KILLARNEY) KOEBERG ROAD, POTSDAM, LEFT N7 RIGHT ABBOTDALE ROAD, LEFT DISIA, RIGHT ACACIA, LEFT JAKARANDA, LEFT ACRELAAN RIGHT FRAISIA RIGHT GARDENIA LEFT HIVICUS, RIGHT LEEUBEKKIE RIGHT HANEKOM LEFT GARDENIA, LEFT IRIS, RIGHT UNKNOWN STREET, RIGHT JAKARANDA, RIGHT ZAMIA STREET, TO MALMESBURY TERM. C) CAPE TOWN - WESBANK (MALMESBURY) VIA KILLARNEY/ABBOTSDALE DEPART FROM CAPE TOWN TO BUITEKANT STREET RIGHT, RIGHT STRAND STREET EXT., NEWMARKET ROAD, ALBERT ROAD, INTO SALT RIVER TRAFFIC CIRCLE AROUND LEFT VOORTREKKER ROAD, LEFT KOEBERG (VIA KILLARNEY) KOEBERG ROAD, POTSDAM, LEFT N7 RIGHT ABBOTSDALE ROAD, LEFT DISIA, RIGHT ACACIA, LEFT JAKARANDA, LEFT ACRELAAN, RIGHT FRAISIA, RIGHT GARDENIA, LEFT HIVICUS, RIGHT LEEUBEKKIE, RIGHT HANEKOM, LEFT GARDENIA, LEFT IRIS, RIGHT UNKNOWN STREET, RIGHT JAKARANDA, RIGHT ZAMIA STREET, IN VIA MALMESBURY TERM VIA IRIS ROAD, ALPHA, RIGHT MYRTLE ROAD, RIGHT THEN WESTBANK PARKING AREA. D) WESBANK (MALMESBURY) - CAPE TOWN VIA ABBOTSDALE/KILLARNEY DEPART FROM WESBANK PARKING AREA, THEN LEFT MYRTLE ROAD, RIGHT ALPHA, TRTS ROAD VIA MALMESBURY TERMINUS IN ZAMIA STREET, LEFT JAKARANDA, LEFT UNKNOWN STREET, LEFT IRIS, RIGHT GARDENIA, RIGHT HANEKOM, LEFT LEEUBEKKIE, LEFT HIVICUS, RIGHT GARDENIA, LEFT FRAISIA, LEFT ACRELAAN, RIGHT JAKARANDA, RIGHT ACACIA, LEFT DISIA, RIGHT ABBOTSDALE ROAD, LEFT N7, RIGHT POTSDAM, KOEBERG ROAD, (VIA KILLLARNEY) KOEBERG ROAD, RIGHT VOORTREKKER ROAD, RIGHT AROUND SALT RIVER TRAFFIC CIRCLE INTO ALBERT ROAD, NEWMARKET ROAD, STRAND STREET EXT., LEFT BUITEKANT STREET TO CAPE TOWN GOLDEN ACRE. E) MALMESBURY - A.D.E. VIA ABBOTSDALE/KALBASKRAAL/ATLANTIS IND DEPART MALMESBURY TERMINUS IN ZAMIA STREET, LEFT JAKARANDA, LEFT UNKNOWN STREET, LEFT IRIS, RIGHT GARDENIA, RIGHT HANEKOM, LEFT LEEUBEKKIE, LEFT HIVICUS, RIGHT GARDENIA, LEFT FRAISIA, LEFT ACRELAAN, RIGHT JAKARANDA, RIGHT ACACIA, LEFT DISIA, RIGHT ABBOTSDALE ROAD, LEFT N7, LEFT INTO KALBASKRAAL ROAD, THEN RETURN VIA KALBASKRAAL ROAD TOWARDS N7, THEN TURN LEFT ONTO N7, RIGHT KLEIN DASSENBERG DRIVE, RIGHT MELKBOS (ATLANTIS IND), LEFT CHRISTOPHER STARKE, THEN ACROSS CHAREL UYS INTO CHRISTOPHER STARKE, LEFT JOHN VAN NIEKERK, THEN OVER CHAREL UYS INTO JOHAN VAN NIEKERK, THEN RIGHT NEIL HARE, RIGHT CHARLES PIERS, RIGHT VIA WILLIAM GOURLAY TO A.D.E. F) A.D.E. MALMESBURY VIA ATLANTIS IND/KALBASKRAAL/ABBOTSDALE DEPART FROM A.D.E. TO GOURLAY WILLIAM VIA LEFT CHARLES PIERS, LEFT NEIL HARE, THEN LEFT JOHN VAN NIEKERK, INTO CHAREL UYS, THEN OVER JOHAN VAN

NIEKERK, CHRISTOPHER STARKE, INTO CHAREL UYS, THEN CHRISTOPHER STARKE, RIGHT (ATLANTIS IND) MELKBOS LEFT KLEIN DASSENBERG DRIVE, LEFT N7 ONTO TURN RIGHT N7 RIGHT TOWARDS KALBASKRAAL ROAD, VIA THEN RETURN RIGHT ABBOTSDALE ROAD, LEFT DISIA, RIGHT ACACIA, LEFT JAKARANDA, LEFT ACRELAAN, RIGHT FRAISIA, RIGHT GARDENIA, LEFT HIVICUS, RIGHT LEEUBEKKIE RIGHT HANEKOM, LEFT GARDENIA, LEFT IRIS, RIGHT UNKNOWN STREET, JAKARANDA, RIGHT ZAMIA STREET, TO MALMESBURY TERM. G) MALMESBURY VIA ABBOTSDALE/KALBASKRAAL/KILLARNEY - CAPE TOWN DEPART MALMESBURY TERMINUS IN ZAMIA STREET, LEFT JAKARANDA, LEFT UNKNOWN STREET, LEFT IRIS, RIGHT GARDENIA, RIGHT HANEKOM, GARDENIA, RIGHT HANEKOM, LEFT LEEUBEKKIE, LEFT HIVICUS, RIGHT GARDENIA, LEFT FRAISIA, LEFT ACRELAAN, RIGHT JAKARANDA, RIGHT ACACIA, LEFT DISIA, RIGHT ABBOTSDALE ROAD, LEFT Ν7. RIGHT POTSDAM, KOEBERG ROAD, (VIA KILLARNEY) KOEBERG ROAD, RIGHT VOORTREKKER ROAD, RIGHT AROUND SALT RIVER TRAFFIC CIRCLE INTO ALBERT ROAD, NEWMARKET ROAD, STRAND STREET EXT., LEFT BUITEKANT STREET TO CAPE TOWN GOLDEN ACRE. H) CAPE TOWN - MALMESBURY VIA KILLARNEY / KALBASKRAAL / ABBOTSDALE DEPART FROM CAPE TOWN GOLDEN ACRE TO BUITEKANT STREET, RIGHT STRAND STREET. EXT NEWMARKET ROAD, ALBERT ROAD, INTO SALT RIVER TRAFFIC CIRCLE AROUND LEFT VOORTREKKER ROAD, LEFT KOEBERG ROAD, (VIA KILLARNEY) KOEBERG ROAD, POTSDAM LEFT N7 RIGHT ABBOTSDALE ROAD, LEFT DISIA LEFT JARKANDA, RIGHT ACRELAAN, RIGHT FRAISIA, RIGHT GARDENIA LEFT HIVICUS, RIGHT LEEUBEKKIE, RIGHT HANEKOM, LEFT GARDENIA, LEFT IRIS RIGHT UNKNOWN STREET, RIGHT JAKARANDA, RIGHT ZAMIA STREET, TO MALMESBURY TERM. I) MALMESBURY - PHILIDELHIA ***** DEPART MALMESBURY TERMINUS VIA MALMESBURY MAIN ROAD, LEFT OLD MAMRE / DARLING ROAD, LEFT PHILAPDELPHIA ROAD TO PHILADELPHIA TERMINUS. J) PHILADELPHIA - MALMESBURY DEPART FROM RIGHT PHILAPDELPHIA ROAD TO PHILADELPHIA TERMINUS, RIGHT OLD MAMRE/DARLING ROAD, MALMESBURY TERMINUS VIA MALMESBURY MAIN ROAD. K) MALMESBURY - DASSENBERG VIA ABBOTSDALE/KALBASKRAAL DEPART MALMESBURY TERMINUS IN ZAMIA STREET, LEFT JAKARANDA, LEFT UNKNOWN STREET, LEFT IRIS, RIGHT GARDENIA, RIGHT HANEKOM, LEFT LEEUBEKKIE, LEFT HIVICUS, RIGHT GARDENIA, LEFT FRAISIA, LEFT ACRELAAN, RIGHT JAKARANDA, RIGHT ACACIA, LEFT DISIA, RIGHT ABBOTSDALE ROAD, RIGHT N7 LEFT DASSENBERG MAIN ROAD TO DASSENBERG TERMINUS L) DASSENBERG - MALMESBURY DEPART FROM DASSENBERG TERM TO DASSEBERG MAIN ROAD, RIGHT DARLING ROAD/OLD MAMRE INTO MALMESBURY ROAD, VIA MALMESBURY. M) MALMESBURY - DASSENBERG

DEPART MALMESBURY TERMINUS VIA MALMESBURY ROAD LEFT INTO OLD MAMRE / DARLING ROAD, LEFT DASSENBERG MAIN ROAD TO DASSENBERG TERMINUS. N) CHATSWORTH VIA DASSENBERG - MALMESBURY DEPART CHATSWORTH TERMINUS IN QUEENS ROAD, LEFT HUDSONSEN ROAD, RIGHT 1ST AVENUE, LEFT MALMESBURY ROAD, RIGHT LINKS, RIGHT MOUNTVIEW ROAD, RIGHT 2ND AVENUE, LEFT ABBOT STREET, RIGHT 5TH AVENUE INTO CHATSWORTH MAIN ROAD, LEFT DASSENBERG MAIN ROAD, LEFT N7, VIA MALMESBURY ROAD TO MALMESBURY TERMINUS. O) MALMESBURY - CHATSWORTH VIA DASSENBERG DEPART FROM MALMESBURY TERMINUS TO MALMESBURY ROAD VIA N7 RIGHT DASSENBERG MAIN ROAD, RIGHT CHARTWORTH MAIN ROAD, INTO 5TH AVENUE, LEFT ABBOT STREET, RIGHT 2ND AVENUE LEFT MOUNTVIEW ROAD LEFT LINKS, LEFT MALMESBURY ROAD, RIGHT 1ST AVENUE, LEFT HUDSONSEN ROAD, RIGHT QUEENS ROAD, IN CHATWORTH TERM. P) DARLING - MALMESBURY ***** DEPART DARLING TERMINUS IN 17TH AVENUE, LEFT DURBAN ROAD, LEFT CALEDON, RIGHT CHURCH STREET, LEFT INTO OLD MAMRE/DARLING STREET, LEFT MALMESBURY ROAD TO TERMINUS. Q) MALMESBURY - DARLING ***** DEPART FROM TERMINUS TO MALMESBURY RIGHT DARLING/OLD MAMRE INTO RIGHT CHURCH STREET LEFT CALEDON, RIGHT DURBAN ROAD, RIGHT 17TH AVENUE DARLING TERMINUS. MALMESBURY - CAPE TOWN NOT MORE THAN 15 RESIDENTS OF MALMESBURY AND KALBASKRAAL AND RESIDENTS OF MALMESBURY, ABBOTSDALE, KALBASKRAAL AND VAN SCHOORSDRIF - EMPLOYED OR AT SCHOOL IN CAPE TOWN AND VICINITY - BETWEEN WESBANK, MALMESBURY AND THE STATION DECK, CAPE TOWN VIA - THE SAME ROUTE. ABBOTSDALE - CAPE TOWN ***** FROM MALMESBURY ALONG NATIONAL ROAD, AS FAR AS ROAD LEADING TO ABBOTSDALE. THEN THROUGH ABBOTSDALE AND KALBASKRAAL BACK INTO AND ALONG THE NATIONAL ROAD, TYGERVALLEY ROAD, KOEBERG ROAD, THROUGH MILNERTON AND BROOKLYN INTO MAITLAND THEN VIA VOORTREKKER ROAD, ALBERT ROAD, RUSSEL STREET, SIR LOWRY ROAD AND PIROW STREET, TO TERMINAL POINT ON THE CAPE TOWN STATION DECK. RETURNING VIA THE SAME ROUTE AS FAR AS THE TERMINAL POINT IN ABBOTSDALE, THEN BACK ONTO AND ALONG THE OLD CAPE TOWN/MALMESBURY ROAD INTO MALMESBURY. PHILADELPHIA - CAPE TOWN ***** FROM MALMESBURY ALONG THE OLD MALMESBURY/CAPE TOWN ROAD AS FAR AS THE ROAD LEADING INTO ABBOTSDALE - RETURNING TO MALMESBURY VIA THE SAME ROUTE AND THEN VIA NATIONAL ROAD, THROUGH PHILADELPHIA TO VAN SCHOORSDRIFT, THEN VIA STEELWATER AND KALKFONTEIN, BACK ONTO AND ALONG THE NATIONAL ROAD AND KOEBERG ROAD, THROUGH MILNERTON INTO MAITLAND, THEN VIA VOORTREKKER ROAD, ALBERT ROAD, RUSSEL STREET, SIR LOWRY ROAD AND PIROW STREET TO TERMINAL

POINT ON THE CAPE TOWN STATION DECK. RETURNING VIA THE SAME ROUTE AS FAR AS THE TERMINAL POINT IN ABBOTSDALE THEN BACK ONTO AND ALONG THE NATIONAL ROAD INTO MALMESBURY. KALBASKRAAL - CAPE TOWN FROM MALMESBURY ALONG OLD MALMESBURY/CAPE TOWN ROAD INTO ABBOTSDALE THEN RETURNING TO AND ALONG SAME ROAD THROUGH KALBASKRAAL ONTO AND ALONG THE NATIONAL ROAD, TIGERVALLEY ROAD AND KOEBERG ROAD, THROUGH MILNERTON INTO MAITLAND THEN VIA VOORTREKKER ROAD, ALBERT ROAD, RUSSEL STREET, SIR LOWRY ROAD, PIROW STREET TO TERMINAL POINT ON THE CAPE TOWN STATION DECK. RETURNING VIA THE SAME ROUTE. MALMESBURY - CAPE TOWN (NATIONAL ROAD) FROM MALMESBURY ALONG NATIONAL ROAD AND KOEBERG ROAD, THROUGH MILNERTON INTO MAITLAND THEN VIA VOORTREKKER ROAD, ALBERT ROAD, RUSSEL STREET, SIR LOWRY ROAD, PIROW STREET TO TERMINAL POINT ON THE CAPE TOWN STATION DECK. RETURN VIA THE SAME ROUTE. MAMRE - CAPE TOWN (VIA PELLA) -FROM MAMRE VIA MAMRE LOCAL ROAD, DARLING ROAD AND MISSION ROAD TO PELLA, BACK ONTO AND ALONG THE DARLING ROAD AND CAPE TOWN/MALMESBURY NATIONAL ROAD, ALONG NATIONAL ROAD AND KOEBERG ROAD THROUGH POTSDAM, KILLARNEY, MILNERTON AND BROOKLYN ONTO VOORTREKKER ROAD, NEWMARKET STREET, RUSSEL STREET, SIR LOWRY ROAD, PIROW STREET, OVER PIROW BRIDGE TO TERMINAL POINT ON CAPE TOWN STATION DECK. RETURN VIA THE SAME ROUTE. MAMRE - CAPE TOWN VIA PELLA, PAARL/CAPE TOWN AND MALMESBURY/CAPE TOWN NATIONAL ROAD: ** FROM MAMRE VIA LOCAL ROAD, DARLING ROAD AND MISSION ROAD INTO PELLA, THEN VIA DARLING ROAD, MALMESBURY/CAPE TOWN NATIONAL ROAD, PAARL/CAPE TOWN NATIONAL ROAD, KOEBERG ROAD, VOORTREKKER ROAD, ALBERT ROAD, NEWMARKET STREET, RUSSEL STREET, SIR LOWRY ROAD, PIROW STREET OVER PIROW BRIDGE TO CAPE TOWN STATION DECK. RETURN VIA THE SAME ROUTE. MAMRE - CAPE TOWN (VIA MELKBOSSTRAND) ***** FROM MAMRE VIA MAMRE LOCAL ROAD AND DARLING ROAD TO ITS INTERSECTION WITH CAPE TOWN/DARLING ROAD, ALONG MELKBOSSTRAND/DARLING ROAD TO MELKBOSSTRAND, THEN ALONG THE COAST ROAD TO BLOUBERGSTRAND, THEN VIA KILLARNEY, MILNERTON AND BROOKLYN ONTO VOORTREKKER ROAD AT MAITLAND, CONTINUING ALONG VOORTREKKER ROAD, ALBERT ROAD, NEWMARKET STREET, RUSSEL STREET, SIR LOWRY ROAD, PIROW STREET OVER PIROW BRIDGE TO TERMINAL POINT ON THE CAPE TOWN STATION DECK. RETURN VIA THE SAME ROUTE. MAMRE - CAPE TOWN (VIA DASSENBERG, CHATSWORTH AND ADDERLEY ROAD) FROM MAMRE VIA SAXONWORLD, CHATSWORTH AND DASSENBERG ONTO NATIONAL ROAD, THEN VIA PHILADELPHIA, ADDERLEY ROAD, DURBANVILLE, BELLVILLE, VOORTREKKER ROAD, ALBERT ROAD, NEWMARKET STREET, RUSSEL STREET, SIR LOWRY ROAD, PIROW STREET OVER PIROW BRIDGE TO TERMINAL POINT ON THE CAPE TOWN STATION DECK. RETURN VIA THE SAME ROUTE. DARLING - MAMRE - CAPE TOWN (VIA PAARDEN EILAND) FROM TERMINAL POINT AT THE ENTRANCE TO THE TOWNSHIP AT DARLING, THROUGH MAMRE ALONG DARLING ROAD TO ITS JUNCTION WITH THE MALMESBURY/CAPE TOWN

NATIONAL ROAD, THEN VIA POTSDAM, KILLARNEY, MILNERTON, KOEBERG ROAD, WYATT STREET (PAARDEN EILAND) SECTION STREET, MARINE DRIVE, TABLE BAY BOULEVARD (WOODSTOCK), LOWER CHURCH STREET, NEW MARKET STREET, RUSSEL STREET, SIR LOWRY ROAD, PIROW STREET, PIROW BRIDGE TO TERMINAL POINT ON CAPE TOWN STATION DECK. RETURN VIA THE SAME ROUTE. NYANGA/GUGULETU TO CALTEX REFINERY/POTSDAM FROM NYANGA TERMINUS VIA GUGULETU AND ROADS NY6 AND NY1 TO KLIPFONTEIN ROAD THEN VIA: (A) VANGUARD DRIVE (AND LANGA) AND GUNNERS CIRCLE; AND/OR (B) NYANGA WEST ROAD, BOUNDARY ROAD, VANGUARD DRIVE, MALMESBURY NATIONAL ROAD TO CALTEX (AFRICA) LIMITED REFINERY AND POTSDAM AND RETURN VIA THE SAME ROUTE. MFULENI TO KUILS RIVER STATION VIA BLACKHEATH STATION: ROUTE A:- FROM MFULENI TOWNSHIP VIA UNNAMED ACCESS ROAD. FROM TOWNSHIP, UNNAMED ROAD, UNNAMED ROAD, UNNAMED ROAD, UNNAMED ROAD, UNNAMED ROAD, UNNAMED ROAD, MAIN ROAD, CAMPAGNE STREET, FABRIEK STREET, UNNAMED ROAD, SAMMY ROAD, STATION ROAD. RETURN VIA THE SAME ROUTE. ROUTE B - MFULENI TO KUILS RIVER STATION VIA NOOIENSFONTEIN ROAD - FROM MFULENI TOWNSHIPS VIA UNNAMED ROAD. FROM TOWNSHIPS, UNNAMED ROAD, NOOIENSFONTEIN ROAD, RAILWAY BRIDGE, DE KUILERN STREET, MURRAY STREET, UNNAMED ROAD, SAMMY ROAD, STATION ROAD. RETURN VIA THE SAME ROUTE. ROUTE C: - MFULENI - NYANGA AND GUGULETU - FROM MFULENI VIA UNNAMED ROAD, THEN ALONG OLD STRAND - CAPE TOWN ROAD TO ITS JUNCTION WITH NATIONAL ROAD N2 AT SWARTKLIP JUNCTION. THEN VIA NATIONAL ROAD N2 AS FAR AS BORCHARDS QUARRY ROAD. THEN ALONG BORCHARDS QUARRY ROAD, NY108, OWEN DRIVE, MILLERS STREET, ZWELITSHA DRIVE, SITHANDATU AVENUE, TERMINUS STREET, NY78, NY1, NY109 TO TERMINUS AT HEIDEVELD STATION. RETURN JOURNEY VIA THE SAME ROUTE. ROUTE D - MFULENI - FAURE - FROM MFULENI VIA UNNAMED ROAD THEN ALONG OLD CAPE TOWN - STRAND ROAD AS FAR AS FAURE. RETURN VIA THE SAME ROUTE. KHAYELITSHA - SOMERSET WEST FROM KHAYELITSHA BUS TERMINUS VIA KHAYELITSHA, LINK ROAD TO SITE C (SITE SERVICE CAMP), THROUGH SITE C TO SWARTKLIP ROAD, RIGHT ONTO KUILS RIVER FREEWAY, ONTO N2 TOWARDS SOMERSET WEST, LEFT R44, RIGHT MAIN ROAD, RIGHT CHURCH STREET TO SOMERSET WEST BUS TERMINUS. RETURN OVER THE REVERSE OF THE ABOUT ROUTE. ATLANTIS ******* A) ATLANTIS - SAXONSEA (INTERNAL) FROM C/O STARKE AND C. UYS VIA C UYS, KERRIA STREET, GARDENIA STREET, OVER CHAREL UYS STREET INTO GARDENIA STREET, GROSVENORE, PALMER, MEERMIN, REYGERSDAL, CHAREL UYS, SAMPSON RIGHT AROUND WESFLEUR, ANNA LANE VIA GROSVENOR TO SAXONSEA TERMINUS AND RETURN. B) ATLANTIS - CNR HEIN AND KLIPFONTEIN ROAD, CAPE TOWN METROPOLITAN AREA ** DEPART SAXONSEA TERMINUS, GROSVENOR, ANNA LANE, BRUTUS, CHAREL UYS, REYGERSDAL, MEERMIN, PALMER AVENUE, GROSVENOR INTO GARDENIA, KERRIA, CHAREL

UYS, DASSENBERG DRIVE, WESTCOAST ROAD, BLAAUWBERG (VIA TABLE VIEW SHOPPING CENTRE), KOEBERG ROAD, (VIA KILLARNEY TERMINUS), MONTAGUE DRIVE, BOSMANDAM ROAD, N7, VANGUARD DRIVE, KLIPFONTEIN ROAD, HEINS ROAD, LANSDOWNE ROAD, OTTERY ROAD, LONEDOWN ROAD, STONELANDS ROADS, SURREN ROAD, HANOVER PARK TERMINUS AND RETURN. C) ATLANTIS (WESFLEUR) - MAMRE AND RETURN FROM A.D.E. VIA WILLIAM GOURLAY, CHARLES PIERS, NIEL HARE ROAD, JOHN VAN NIEKERK STREET, CHAREL UYS DRIVE, CHRISTOPHER STARKE, CHAREL UYS DRIVE, OLD MAMRE/DARLING ROAD, MAMRE MAIN ROAD, AROUND TRAFFIC CIRCLE, ENON ROAD, PARADISE ROAD, SILVERSTREAM ROAD, TO CNR. OLD MAMRE/DARLING ROAD AND RETURN. D) ATLANTIS (WESFLEUR) - MALMESBURY AND RETURN ***** FROM A.D.E. VIA WILLIAM GOURLAY, CHARLES PIERS, NIEL HARE ROAD, JOHN VAN NIEKERK STREET, CHAREL UYS, JOHAN VAN NIEKERK STREET, CHRISTOPHER STARKE, CHAREL UYS, MELKBOS STREET (ATLANTIS INDUSTRIA), KLEIN DASSENBERG DRIVE, Ν7 TOWARDS KALBASKRAAL ROAD, ONTO KALBASKRAAL ROAD, N7, ABBOTSDALE ROAD, DISIA STREET, ACACIA STREET, JAKARANDA STREET, ACRELAAN, FRAISIA STREET, GARDENIA STREET, HIVICUS STREET, LEEUBEKKIE STREET, HANEKOM STREET, GARDENIA STREET, IRIS STREET, JAKARANDA STREET, ZAMIA STRAAT, MALMESBURY TERMINUS AND RETURN. TO AND FROM MITCHELLS PLAIN ********************* A) MITCHELLS PLAIN - NYANGA STATION FROM THE TERMINUS IN MITCHELLS PLAIN (TOWN CENTRE), EISLEBEN ROAD OR WELTEVREDEN ROAD, LANSDOWNE ROAD, DUINEFONTEIN ROAD, NYANGA STATION AND RETURN. B) MITCHELLS PLAIN - MANNENBERG TERMINUS MITCHELLS PLAIN TERMINUS (TOWN CENTRE), EISLEBEN ROAD OR WELTEVREDEN ROAD, LANSDOWNE ROAD, VYGEKRAAL STREET, MANENBERG TERMINUS AND RETURN. C) MITCHELLS PLAIN - BLUE WATERS HOLIDAY RESORT FROM TERMINUS IN MITCHELLS PLAIN (TOWN CENTRE), VIA SWARTKLIP ROAD TO THE MUNICIPAL OFFICE IN BLUE WATERS HOLIDAY RESORT AND RETURN. D) MITCHELLS PLAIN - SWARTKLIP INDUSTRIA FROM TERMINUS IN MITCHELLS PLAIN (TOWN CENTRE) VIA MORGENSTER TO THE TERMINUS AT SWARTKLIP INDUSTRIA AREA AND RETURN. E) MITCHELLS PLAIN - CROSSROADS ******************************* FROM TERMINUS IN MITCHELLS PLAIN (TOWN CENTRE) VIA EISLEBEN ROAD TO TERMINUS IN CROSSROADS AND RETURN. F) MITCHELLS PLAIN TERMINUS - MITCHELLS PLAIN RAILWAY STATION BETWEEN TERMINUS IN MITCHELLS PLAIN (TOWN CENTRE) AND THE RAILWAY STATION IN MITCHELLS PLAIN AND RETURN. G) MITCHELLS PLAIN INTERNAL ROUTE

********** LENTEGEUR STATION BUS TERMINUS, LAVENDER ROAD, MERRYDALE ROAD, SNAPDRAGON ROAD, EISLEBEN ROAD, EROS WAY, MITCHELL AVENUE, MORGENSTER ROAD, WESTGATE MALL, MORGENSTER ROAD, DAGBREEK STREET, PARK ROAD, THE CEDARS, WELTEVREDEN, SPINE ROAD, CARAVELLE ROAD, MERRYDALE ROAD, SPINE ROAD, KATDORING STREET 6TH AVENUE 7TH AVENUE, TOWN CENTRE TERMINUS AND RETURN. H) STRANDFONTEIN - BUCK ROAD TERMINUS FROM STRANDFONTEIN (SUBURB OF MITCHELLS PLAIN) VIA STRANDFONTEIN ROAD, FIFTH AVENUE TO BUCK ROAD TERMINUS AND RETURN. I) STRANDFONTEIN - HANOVER PARK TERMINUS ***** FROM STRANDFONTEIN (SUBURB OF MITCHELLS PLAIN) VIA STRANDFONTEIN ROAD, WETTON CIRCLE, LANSDOWNE ROAD TO HANOVER PARK TERMINUS AND RETURN TO STRANDFONTEIN. J) STRANDFONTEIN - MUIZENBERG FROM STRANDFONTEIN (SUBURB OF MITCHELLS PLAIN) VIA BADEN POWELL DRIVE, ROYAL ROAD, BEACH ROAD TO ATLANTIC ROAD TERMINUS, MUIZENBERG AND RETURN VIA THE SAME ROUTE. K) MITCHELLS PLAIN - ATHLONE INDUSTRIA ***** FROM MITCHELLS PLAIN (TOWN CENTRE) VIA WELTEVREDEN ROAD, LANSDOWNE ROAD, VANGUARD DRIVE, NEW TURFHALL ROAD, DAVID STREET, NOLL STREET, ANGELA STREET AND CLAUDE STREET TO ATHLONE INDUSTRIA AND RETURN VIA THE SAME ROUTE. THE FOLLOWING CONDITIONS ARE IMPOSED ON THIS OPERATING LICENCE IN RESPECT OF SCHEDULED BUS SERVICES. THE OPERATING LICENCE IS ISSUED FOR A PERIOD OF FIVE YEARS OR UNTIL THE CURRENT INTERIM CONTRACT IS REPLACED BY A NEGOTIATED CONTRACT (ENTERED INTO BETWEEN THE CITY OF CAPE TOWN AND THE GOLDEN ARROW BUS SERVICES) AS CONTEMPLATED IN SECTION 41 OF THE NATIONAL LAND TRANSPORT ACT (ACT 5 OF 2009), WHICHEVER OCCURS FIRST. WHERE THE INTERIM CONTRACT BETWEEN THE PROVINCIAL GOVERNMENT AND THE OPERATING LICENCE HOLDER (INCLUDING ALL ADDENDUMS TO THIS CONTRACT) IS TERMINATED, THE OPERATING LICENCE WILL BE CANCELLED SUMMARILY. WHERE THE INTERIM CONTRACT IS AMENDED SO AS TO CHANGE THE AUTHORITY CONVEYED BY THE OPERATING LICENCE, OR TO EXTEND THE DURATION OF THE CONTRACT, THE PROVINCIAL REGULATORY ENTITY MUST AMEND THE OPERATING LICENCE ACCORDINGLY. THE SERVICE TO WHICH THE OPERATING LICENCE RELATES MUST BE PROVIDED IN ACCORDANCE WITH THE VEHICLE OPERATOR AGREEMENT ENTERED INTO BETWEEN THE PROVINCIAL GOVERNMENT AND THE OPERATING LICENCE HOLDER. CHARTER SERVICE ******** 1.FROM POINTS WITHIN A RADIUS OF 20 KM FROM THE OPERATOR'S PLACE OF BUSINESS AT CHRISTOPHER STARK ROAD, ATLANTIS TO PLACES SITUATED WITHIN AN AREA WITH A RADIUS OF 240 KILOMETRES AND RETURN. 2.FROM POINTS WITHIN A RADIUS OF 67 KM FROM THE OPERATOR'S PLACE OF BUSINESS AT 103 BOFORS CIRCLE, EPPING INDUSTRIA TO PLACES SITUATED WITHIN AN AREA WITH A RADIUS OF 240 KILOMETRES AND RETURN. 3.FROM POINTS WITHIN THE MAGISTERIAL DISTRICTS OF BELLVILLE, CAPE TOWN, SIMONSTOWN, WYNBERG, GOODWOOD, KUILS RIVER AND BRACKENFELL TO PLACES SITUATED WITHIN AN AREA WITH A RADIUS OF 240 KILOMETRES AND RETURN

4. FROM POINTS WITHIN A RADIUS OF 20KM FROM MAMRE TO PLACES SITUATED WITHIN AN AREA WITH A RADIUS OF 240 KILOMETRES AND RETURN. CONVEYANCE BY TENDER OR CONTRACT: CONVEYANCE UNDERTAKEN AS AND WHEN REQUIRED - THE CONVEYANCE BY CONTRACT OR AGREEMENT WITH ANY INDUSTRIAL OR COMMERCIAL CONCERN ON THE FOLLOWING ROUTES: (A) WITHIN THE MAGISTERIAL DISTRICT OF THE CAPE, BELLVILLE, WYNBERG, GOODWOOD, KUILS RIVER AND SIMONSTOWN OF THE EMPLOYEES IN THE EMPLOY OF SUCH CONCERN BETWEEN RESIDENTIAL AREA AND PLACE OF EMPLOYMENT WITHIN THE MAGISTERIAL DISTRICTS OF THE CAPE, BELLVILLE, WYNBERG, GOODWOOD, KUILS RIVER AND SIMONSTOWN ALONG ANY EXISTING BUS ROUTE OPERATED BY THE HOLDER OR ALONG ANY COMBINATION OF SUCH ROUTES WITH A DEVIATION FROM OR TO POINTS SITUATED ON EXISTING BUS ROUTES TO OR FROM POINTS SITUATED WITHIN A RADIUS OF 3 KM FROM SUCH ROUTES AND RETURN. TIMETABLE: AS AND WHEN REQUIRED. SCALE OF CHARGES: AS CONTRACTED (B) PERSONS ATTENDING SOCIAL FUNCTIONS OR OTHER PLACES OF AMUSEMENT OR SIGHTSEEING TOURS TO PLACES OF INTEREST OR ATTENDING PICNICS AND SPORTS. FROM ANY PLACE SITUATED NOT MORE THAN 2KM FROM ANY OTHER PLACE SITUATED NOT MORE THAN 2 KM FROM AN EXISTING AUTHORISED ROUTE OF THE HOLDER. (C) PERSONS ATTENDING HOSPITALS OR CLINICS FOR THE PURPOSE OF RECEIVING MEDICAL TREATMENT OR UNDERGOING MEDICAL EXAMINATIONS FROM ANY PLACE SITUATED NOT MORE THAN 2 KM FROM ANY EXISTING AUTHORISED ROUTE OR THE HOLDER TO HOSPITALS OR CLINICS SITUATED NOT MORE THAN 2KM FROM AN EXISTING AUTHORISED ROUTE OF THE HOLDER AND RETURN. GENERIC CONDITIONS IMPOSED ON THIS OPERATING LICENCE IN TERMS OF SECTION 57(5) OF THE NLTA 5/2009: A). THAT THE SERVICE AUTHORIZED BY THE OPERATING LICENCE IS PROVIDED WITH Α VEHICLE THAT IS AT ALL TIMES COMPLIANT WITH THE CONDITIONS OF THE NATIONAL ROAD TRAFFIC ACT (93 OF 1996) AND THE NATIONAL LAND TRANSPORT ACT (ACT 5 OF 2009). B).THAT THE SERVICE AUTHORIZED BY THE OPERATING LICENCES IS AT ALL TIMES PROVIDED IN A MANNER THAT IS SAFE FOR PASSENGERS AND THAT PASSENGERS ARE AТ ALL TIMES TREATED WITH RESPECT AND DIGNITY. C).THAT THE OPERATING LICENCE ONLY BE USED IN RESPECT OF THE VEHICLE SPECIFIED THEREIN. D).THE OPERATOR MUST ENSURE THAT THE DRIVER OF THE VEHICLE SPECIFIED IN THE OPERATING LICENCE IS PROPERLY LICENCED AND HOLD THE REQUIRED PROFESSIONAL DRIVING PERMIT (PRDP). E).THAT THE OPERATOR AND HIS OR HER AUTHORISED EMPLOYEES ALWAYS MAINTAIN GOOD RELATIONS WITH THE GOVERNMENT DEPARTMENTS. F). THE OPERATOR OR HIS OR HER AUTHORISED EMPLOYEES MAY NOT THREATEN OR INTIMIDATE ANY PERSON OR FELLOW OPERATORS. G).WHERE THE OPERATOR OR HIS OR HER AUTHORISED EMPLOYEES IS INVOLVED IN

VIOLENT CONFRONTATIONS, THE OPERATING LICENCE WILL BE SUMMARILY CANCELLED USING THE PROVISIONS OF SECTION 79 OF THE NLTA. H).THE OPERATOR AND HIS OR HER AUTHORISED EMPLOYEES MAY NOT DISRUPT ANY GOVERNMENT MEETINGS. I). THE VEHICLE SPECIFIED IN THIS OPERATING LICENCE IS REGISTERED IN THE NAME OF THE OPERATING LICENCE HOLDER J).A DUPLICATE ORIGINAL OPERATING LICENCE MARKED "FOR THE FILE" HAS BEEN ISSUED FOR THE SAME VEHICLE. THE SERIAL NUMBER OF THIS FACE VALUE DOCUMENT IS 3440602. THIS DUPLICATE DOCUMENT MUST BE KEPT IN A SAFE PLACE BY THE OPERATOR (NOT IN THE VEHICLE) AND CANNOT BE USED TO PROVIDE ANY FORM OF PUBLIC TRANSPORT SERVICE. K.WHERE THE ORIGINAL OPERATING LICENCE "MARKED FOR THE VEHICLE" IS LOST OR DAMAGED, THE HOLDER MUST IMMEDIATELY APPLY FOR A DUPLICATE OPERATING LICENCE. THE DUPLICATE ORIGINAL OPERATING LICENCE MARKED "FOR THE FILE" MAY HOWEVER BE USED BY THE OPERATOR DURING COURT CASES TO SHOW THAT THE VEHICLE IS LINKED TO A VALID OPERATING LICENCE. L).WHERE THE DUPLICATE ORIGINAL OPERATING LICENCE MARKED "FOR THE FILE" TS USED TO PROVIDE A PUBLIC TRANSPORT SERVICE WITH A VEHICLE NOT SPECIFIED THEREIN (DIFFERENT REGISTRATION, CHASSIS OR ENGINE NUMBER), THE OPERATING LICENCE WILL BE SUMMARILY WITHDRAWN USING THE PROVISIONS OF SECTION 79 OF THE NATIONAL LAND TRANSPORT ACT (ACT NO.5 OF 2009). IN SUCH CASES, THE OPERATOR WILL HAVE TO SURRENDER BOTH ORIGINAL OPERATING LICENCES AS WELL AS DISTINGUISHING MARKS RELATING TO THE SERVICE. OP.8246969. (2) G.A.B.S. (PTY) LTD ID NO 920123407. (3) DISTRICT: GANYESA. POSTAL ADDRESS: P.O. BOX 1795, CAPE TOWN, 8000. (4) NEW APPLICATION. (5) 1 X 91 PASSENGERS. (6) THE CONVEYANCE OF PERSONS ON A PARTICULAR BUS ROUTE. (7) AUTHORITY: BUS ROUTES: ******** PASSENGERS AND THEIR PERSONAL EFFECTS, LUGGAGE AND PARCELS WITHIN THE MAGISTERIAL DISTRICTS OF THE CAPE, WYNBERG, BELLVILLE, SIMONSTOWN, GOODWOOD AND KUILSRIVER AND PASSENGERS AND THEIR PERSONAL EFFECTS, LUGGAGE AND PARCELS OVER THE FOLLOWING ROUTES CITY - BLOUBERG - MELKBOSSTRAND - FROM RIEBEECK STREET, ADDERLEY STREET, HEERENGRACHT, HERTZOG BOULEVARD, PIROW STREET, NATIONAL ROAD, MARINE DRIVE. PAARDEN ISLAND ROAD, CARLISLE STREET, NEPTUNE STREET, SERVICE ROAD, SECTION STREET, KOEBERG ROAD TO KILLARNEY, THEN BLOUBERG MAIN ROAD, OTTO DU PLESSIS DRIVE, SIR DAVID BAIRD DRIVE, BLOUBERG, THEN ALONG SIR BAIRD DRIVE, OTTO DU PLESSIS DRIVE, 11TH AVENUE (MELKBOSSTRAND), MOSTERT STREET, TO TERMINUS ΤN 6TH AVENUE: RETURNING VIA 6TH AVENUE, OTTO DU PLESSIS DRIVE, THEN SAME ROUTE AS FAR AS HEERENGRACHT, HANS STRIJDOM AVENUE, LONG STREET TO RIEBEECK STREET. SCOTTSDENE (KRAAIFONTEIN) - HOCROFT FARM - DURBANVILLE

FROM SCOTTSDENE (KRAAIFONTEIN) ALONG THE OLD PAARL ROAD LEFT INTO AND ALONG THE FISANTEKRAAL - AGTER PAARL ROAD THEN LEFT INTO AND ALONG THE MALMESBURY - DURBANVILLE ROAD TO A TERMINAL POINT IN DURBANVILLE. RETURN VIA THE SAME ROUTE. BELLVILLE STATION - KRAAIFONTEIN - SCOTTSDENE AND DE NOVO FROM BLANCKENBERG STREET AND/OR CHARL MALAN STREET ALONG RAILWAY STREET, WILSHAMER STREET, CHARL MALAN STREET, DURBAN STREET, VOORTREKKER ROAD, OLD PAARL ROAD, AS FAR AS DE NOVO - RETURNING VIA OLD PAARL ROAD, VOORTREKKER ROAD, DURBAN STREET, RAILWAY STREET, BLANCKENBERG STREET AND WILSHAMMER STREET TO CHARL MALAN STREET. BELLVILLE STATION - BLACKHEATH - LAYMORE FARM FROM BELLVILLE STATION, VIA SOUTH STREET, BLANCKENBERG STREET, WILSHAMMER STREET, CHARL MALAN STREET, VOORTREKKER ROAD, STRAND ROAD, STATION ROAD ΤO KUILS RIVER STATION, RETURNING TO STRAND ROAD AND CONTINUING AS FAR AS: A. JUNCTION OF WIMBLEDON ROAD, THEN ALONG WIMBLEDON ROAD TO B.M.C. MOTOR COMPANY WORKS, RETURNING VIA SAME ROUTE TO BELLVILLE STATION. B. LAYMORE FARM, RETURNING VIA SAME ROUTE TO BELLVILLE STATION. EERSTE RIVER - KLEINVLEI ***** FROM EERSTE RIVER STATION VIA THE STRAND ROAD THEN ALONG KLEINVLEI STREET AND KEEROM STREET TO A POINT AT THE END OF THE EXISTING KEEROM STREET NEAR ITS INTERSECTION WITH PROTEA AVENUE. RETURN VIA THE SAME ROUTE TO EERSTE RIVER STATION. MOWBRAY - CALTEX REFINERY - POTSDAM FROM MOWBRAY VIA DURBAN ROAD, KLIPFONTEIN ROAD, ATHLONE, KLIPFONTEIN ROAD, VANGUARD DRIVE, GUNNERS CIRCLE, VANGUARD DRIVE AND BOUNDARY ROAD AND MALMESBURY NATIONAL ROAD (N7), TO CALTEX (AFRICA) LIMITED REFINERY AND POTSDAM. KILLARNEY - NUCLEAR POWER STATION AT DUINEFONTEIN FROM THE CAMBRIDGE HOTEL, MILNERTON VIA KOEBERG ROAD TO KILLARNEY THEN VIA BLOUBERG MAIN ROAD, OTTO DU PLESSIS DRIVE, SIR DAVID BAIRD DRIVE, BLOUBERG THEN ALONG SIR DAVID BAIRD DRIVE, OTTO DU PLESSIS DRIVE, 11TH AVENUE (MELKBOSSTRAND) MOSTERT STREET AS FAR AS MELKBOSSTRAND TERMINUS IN 6TH AVENUE THEN ALONG THE DUINEFONTEIN ROAD AS FAR AS THE NUCLEAR POWER STATION AT DUINEFONTEIN. RETURN VIA THE SAME ROUTE. HANOVER PARK - FIRGROVE (DIRECT) ***** FROM FIRGROVE STATION ROAD, INTO VOORTREKKER ROAD PASS FAURE STATION, LEFT INTO THE STELLENBOSCH NATIONAL ROAD, RIGHT INTO OLD STRAND ROAD, LEFT INTO THE KUILS RIVER NATIONAL ROAD, RIGHT INTO THE SWARTKLIP ROAD, OVER THE RAILWAY CROSSING TO CROSSROADS AT PHILIPPI. ALONG LANSDOWNE ROAD INTO HANOVER PARK AVENUE, SURRAN ROAD, STONELANDS ROAD, LONSTON ROAD, TO A

TERMINAL POINT IN LANSPORT ROAD, HANOVER PARK TERMINUS. RETURN VIA THE SAME ROUTE. FIRGROVE - HANOVER PARK (VIA COAST ROAD) FROM FIRGROVE STATION VIA OLD STRAND ROAD LEFT INTO AND ALONG STELLENBOSCH ROAD OVER NATIONAL ROAD (N2) BRIDGE INTO THE COASTAL ROAD (BADEN POWELL DRIVE) RIGHT INTO AND ALONG SWARTKLIP ROAD LEFT INTO LANSDOWNE ROAD RIGHT INTO HEIN ROAD LEFT INTO LANSDOWNE ROAD AS FAR AS HANOVER PARK TERMINUS. RETURN VIA THE SAME ROUTE. DASSENBERG - KILLARNEY FROM DASSENBERG - SIDING AND CHATSWORTH ALONG THE LOCAL ROAD TO ITS INTERSECTION WITH CAPE TOWN/MALMESBURY NATIONAL ROAD (N7) ALONG THE NATIONAL ROAD TO ITS INTERSECTION WITHIN THE ROAD LEADING TO POTSDAM. THROUGH POTSDAM TO AN INTERCHANGE POINT AT KILLARNEY. RETURN VIA SAME ROUTE. KILLARNEY - HANOVER PARK FROM KILLARNEY VIA KOEBERG ROAD, PLATTERKLOOF ROAD, MALMESBURY NATIONAL ROAD (N7), VANGUARD DRIVE, HEIN ROAD AND LANSDOWNE ROAD TO HANOVER PARK TERMINUS. RETURN VIA SAME ROUTE. DASSENBERG SIDING - CAPE TOWN VIA NATIONAL ROAD FROM DASSENBERG SIDING VIA CHATSWORTH AND GROENRIVIER ONTO AND ALONG THE NATIONAL ROAD (N7), KOEBERG ROAD, VOORTREKKER ROAD, ALBERT ROAD, RUSSEL STREET, SIR LOWRY ROAD, PIROW STREET OVER PIROW BRIDGE TO TERMINAL POINT ON THE CAPE TOWN GOLDEN ACRE. RETURN VIA THE SAME ROUTE, SUBJECT TO THE CONDITION THAT ON THE FORWARD JOURNEY TO CAPE TOWN NO PASSENGERS BE PICKED UP ALONG THE NATIONAL ROAD (N7) AND ON THE RETURN JOURNEY FROM CAPE TOWN NO PASSENGERS BE SET DOWN ALONG THE NATIONAL ROAD (N7). MALMESBURY ROUTE DESCRIPTION: **** A) MALMESBURY VIA ABBOTSDALE/KILLARNEY - CAPE TOWN DEPART MALMESBURY TERMINUS IN ZAMIA STREET, LEFT JAKARANDA, LEFT UNKNOWN STREET, LEFT IRIS, RIGHT GARDENIA, RIGHT HANEKOM, LEFT LEEUBEKKIE, LEFT HIVICUS, RIGHT GARDENIA, LEFT FRAISIA, LEFT ACRELAAN, RIGHT JAKARANDA, RIGHT ACACIA, LEFT DISIA, RIGHT ABBOTSDALE ROAD, LEFT N7, RIGHT POTSDAM, KOEBERG ROAD, (VIA KILLARNEY) KOEBERG ROAD, RIGHT VOORTREKKER ROAD, RIGHT AROUND SALT RIVER TRAFFIC CIRCLE INTO ALBERT ROAD, NEWMARKET ROAD, STRAND STREET EXT., LEFT BUITEKANT STREET TO CAPE TOWN, GOLDEN ACRE. B) CAPE TOWN - MALOMESBURY VIA KILLARNEY/ABBOTSDALE DEPART FROM CAPE GOLDEN ACRE, TO BUITEKANT STREET RIGHT STRAND STREET EXT, NEWMARKET ROAD, ALBERT ROAD, INTO SALT RIVER TRAFFIC CIRCLE ARUND LEFT VOORTREKKER ROAD, LEFT KOEBERG ROAD (VIA KILLARNEY) KOEBERG ROAD, POTSDAM, LEFT N7 RIGHT ABBOTDALE ROAD, LEFT DISIA, RIGHT ACACIA, LEFT JAKARANDA, LEFT ACRELAAN RIGHT FRAISIA RIGHT GARDENIA LEFT HIVICUS, RIGHT LEEUBEKKIE RIGHT HANEKOM LEFT GARDENIA, LEFT IRIS, RIGHT UNKNOWN STREET, RIGHT JAKARANDA, RIGHT ZAMIA STREET, TO MALMESBURY TERM. C) CAPE TOWN - WESBANK (MALMESBURY) VIA KILLARNEY/ABBOTSDALE

No. 35418 467

DEPART FROM CAPE TOWN TO BUITEKANT STREET RIGHT, RIGHT STRAND STREET EXT., NEWMARKET ROAD, ALBERT ROAD, INTO SALT RIVER TRAFFIC CIRCLE AROUND LEFT VOORTREKKER ROAD, LEFT KOEBERG (VIA KILLARNEY) KOEBERG ROAD, POTSDAM, LEFT N7 RIGHT ABBOTSDALE ROAD, LEFT DISIA, RIGHT ACACIA, LEFT JAKARANDA, LEFT ACRELAAN, RIGHT FRAISIA, RIGHT GARDENIA, LEFT HIVICUS, RIGHT LEEUBEKKIE, RIGHT HANEKOM, LEFT GARDENIA, LEFT IRIS, RIGHT UNKNOWN STREET, RIGHT JAKARANDA, RIGHT ZAMIA STREET, IN VIA MALMESBURY TERM VIA IRIS ROAD, ALPHA, RIGHT MYRTLE ROAD, RIGHT THEN WESTBANK PARKING AREA. D) WESBANK (MALMESBURY) - CAPE TOWN VIA ABBOTSDALE/KILLARNEY DEPART FROM WESBANK PARKING AREA, THEN LEFT MYRTLE ROAD, RIGHT ALPHA, IRIS ROAD VIA MALMESBURY TERMINUS IN ZAMIA STREET, LEFT JAKARANDA, LEFT UNKNOWN STREET, LEFT IRIS, RIGHT GARDENIA, RIGHT HANEKOM, LEFT LEEUBEKKIE, LEFT HIVICUS, RIGHT GARDENIA, LEFT FRAISIA, LEFT ACRELAAN, RIGHT JAKARANDA, RIGHT ACACIA, LEFT DISIA, RIGHT ABBOTSDALE ROAD, LEFT N7, RIGHT POTSDAM, KOEBERG ROAD, (VIA KILLLARNEY) KOEBERG ROAD, RIGHT VOORTREKKER ROAD, RIGHT AROUND SALT RIVER TRAFFIC CIRCLE INTO ALBERT ROAD, NEWMARKET ROAD, STRAND STREET EXT., LEFT BUITEKANT STREET TO CAPE TOWN GOLDEN ACRE. E) MALMESBURY - A.D.E. VIA ABBOTSDALE/KALBASKRAAL/ATLANTIS IND DEPART MALMESBURY TERMINUS IN ZAMIA STREET, LEFT JAKARANDA, LEFT UNKNOWN STREET, LEFT IRIS, RIGHT GARDENIA, RIGHT HANEKOM, LEFT LEEUBEKKIE, LEFT HIVICUS, RIGHT GARDENIA, LEFT FRAISIA, LEFT ACRELAAN, RIGHT JAKARANDA, RIGHT ACACIA, LEFT DISIA, RIGHT ABBOTSDALE ROAD, LEFT N7, LEFT INTO KALBASKRAAL ROAD, THEN RETURN VIA KALBASKRAAL ROAD TOWARDS N7, THEN TURN LEFT ONTO N7, RIGHT KLEIN DASSENBERG DRIVE, RIGHT MELKBOS (ATLANTIS IND), LEFT CHRISTOPHER STARKE, THEN ACROSS CHAREL UYS INTO CHRISTOPHER STARKE, LEFT JOHN VAN NIEKERK, THEN OVER CHAREL UYS INTO JOHAN VAN NIEKERK, THEN RIGHT NEIL HARE, RIGHT CHARLES PIERS, RIGHT VIA WILLIAM GOURLAY TO A.D.E. F) A.D.E. MALMESBURY VIA ATLANTIS IND/KALBASKRAAL/ABBOTSDALE DEPART FROM A.D.E. TO GOURLAY WILLIAM VIA LEFT CHARLES PIERS, LEFT NEIL HARE, THEN LEFT JOHN VAN NIEKERK, INTO CHAREL UYS, THEN OVER JOHAN VAN NIEKERK, CHRISTOPHER STARKE, INTO CHAREL UYS, THEN CHRISTOPHER STARKE, RIGHT (ATLANTIS IND) MELKBOS LEFT KLEIN DASSENBERG DRIVE, LEFT N7 ONTO TURN RIGHT N7 RIGHT TOWARDS KALBASKRAAL ROAD, VIA THEN RETURN RIGHT ABBOTSDALE ROAD, LEFT DISIA, RIGHT ACACIA, LEFT JAKARANDA, LEFT ACRELAAN, RIGHT FRAISIA, RIGHT GARDENIA, LEFT HIVICUS, RIGHT LEEUBEKKIE RIGHT HANEKOM, LEFT GARDENIA, LEFT IRIS, RIGHT UNKNOWN STREET, JAKARANDA, RIGHT ZAMIA STREET, TO MALMESBURY TERM. G) MALMESBURY VIA ABBOTSDALE/KALBASKRAAL/KILLARNEY - CAPE TOWN DEPART MALMESBURY TERMINUS IN ZAMIA STREET, LEFT JAKARANDA, LEFT UNKNOWN STREET, LEFT IRIS, RIGHT GARDENIA, RIGHT HANEKOM, GARDENIA, RIGHT HANEKOM, LEFT LEEUBEKKIE, LEFT HIVICUS, RIGHT GARDENIA, LEFT FRAISIA, LEFT ACRELAAN, RIGHT JAKARANDA, RIGHT ACACIA, LEFT DISIA, RIGHT ABBOTSDALE ROAD, LEFT Ν7, RIGHT POTSDAM, KOEBERG ROAD, (VIA KILLARNEY) KOEBERG ROAD, RIGHT

VOORTREKKER ROAD, RIGHT AROUND SALT RIVER TRAFFIC CIRCLE INTO ALBERT ROAD, NEWMARKET ROAD, STRAND STREET EXT., LEFT BUITEKANT STREET TO CAPE TOWN GOLDEN ACRE. H) CAPE TOWN - MALMESBURY VIA KILLARNEY / KALBASKRAAL / ABBOTSDALE DEPART FROM CAPE TOWN GOLDEN ACRE TO BUITEKANT STREET, RIGHT STRAND STREET, EXT NEWMARKET ROAD, ALBERT ROAD, INTO SALT RIVER TRAFFIC CIRCLE AROUND LEFT VOORTREKKER ROAD, LEFT KOEBERG ROAD, (VIA KILLARNEY) KOEBERG ROAD, POTSDAM LEFT N7 RIGHT ABBOTSDALE ROAD, LEFT DISIA LEFT JARKANDA, RIGHT ACRELAAN, RIGHT FRAISIA, RIGHT GARDENIA LEFT HIVICUS, RIGHT LEEUBEKKIE, RIGHT HANEKOM, LEFT GARDENIA, LEFT IRIS RIGHT UNKNOWN STREET, RIGHT JAKARANDA, RIGHT ZAMIA STREET, TO MALMESBURY TERM. I) MALMESBURY - PHILIDELHIA ***** DEPART MALMESBURY TERMINUS VIA MALMESBURY MAIN ROAD, LEFT OLD MAMRE/DARLING ROAD, LEFT PHILAPDELPHIA ROAD TO PHILADELPHIA TERMINUS. J) PHILADELPHIA - MALMESBURY DEPART FROM RIGHT PHILAPDELPHIA ROAD TO PHILADELPHIA TERMINUS, RIGHT OLD MAMRE/DARLING ROAD, MALMESBURY TERMINUS VIA MALMESBURY MAIN ROAD. K) MALMESBURY - DASSENBERG VIA ABBOTSDALE/KALBASKRAAL DEPART MALMESBURY TERMINUS IN ZAMIA STREET, LEFT JAKARANDA, LEFT UNKNOWN STREET, LEFT IRIS, RIGHT GARDENIA, RIGHT HANEKOM, LEFT LEEUBEKKIE, LEFT HIVICUS, RIGHT GARDENIA, LEFT FRAISIA, LEFT ACRELAAN, RIGHT JAKARANDA, RIGHT ACACIA, LEFT DISIA, RIGHT ABBOTSDALE ROAD, RIGHT N7 LEFT DASSENBERG MAIN ROAD TO DASSENBERG TERMINUS L) DASSENBERG - MALMESBURY DEPART FROM DASSENBERG TERM TO DASSEBERG MAIN ROAD, RIGHT DARLING ROAD/OLD MAMRE INTO MALMESBURY ROAD, VIA MALMESBURY. M) MALMESBURY - DASSENBERG DEPART MALMESBURY TERMINUS VIA MALMESBURY ROAD LEFT INTO OLD MAMRE/DARLING ROAD, LEFT DASSENBERG MAIN ROAD TO DASSENBERG TERMINUS. N) CHATSWORTH VIA DASSENBERG - MALMESBURY DEPART CHATSWORTH TERMINUS IN QUEENS ROAD, LEFT HUDSONSEN ROAD, RIGHT 1ST AVENUE, LEFT MALMESBURY ROAD, RIGHT LINKS, RIGHT MOUNTVIEW ROAD, RIGHT 2ND AVENUE, LEFT ABBOT STREET, RIGHT 5TH AVENUE INTO CHATSWORTH MAIN ROAD, LEFT DASSENBERG MAIN ROAD, LEFT N7, VIA MALMESBURY ROAD TO MALMESBURY TERMINUS. O) MALMESBURY - CHATSWORTH VIA DASSENBERG DEPART FROM MALMESBURY TERMINUS TO MALMESBURY ROAD VIA N7 RIGHT DASSENBERG MAIN ROAD, RIGHT CHARTWORTH MAIN ROAD, INTO 5TH AVENUE, LEFT ABBOT STREET, RIGHT 2ND AVENUE LEFT MOUNTVIEW ROAD LEFT LINKS, LEFT MALMESBURY ROAD,

RIGHT 1ST AVENUE, LEFT HUDSONSEN ROAD, RIGHT QUEENS ROAD, IN CHATWORTH TERM. P) DARLING - MALMESBURY ***** DEPART DARLING TERMINUS IN 17TH AVENUE, LEFT DURBAN ROAD, LEFT CALEDON, RIGHT CHURCH STREET, LEFT INTO OLD MAMRE/DARLING STREET, LEFT MALMESBURY ROAD TO TERMINUS. Q) MALMESBURY - DARLING ***** DEPART FROM TERMINUS TO MALMESBURY RIGHT DARLING/OLD MAMRE INTO RIGHT CHURCH STREET LEFT CALEDON, RIGHT DURBAN ROAD, RIGHT 17TH AVENUE DARLING TERMINUS. MALMESBURY - CAPE TOWN **************** NOT MORE THAN 15 RESIDENTS OF MALMESBURY AND KALBASKRAAL AND RESIDENTS OF MALMESBURY, ABBOTSDALE, KALBASKRAAL AND VAN SCHOORSDRIF - EMPLOYED OR AT SCHOOL IN CAPE TOWN AND VICINITY - BETWEEN WESBANK, MALMESBURY AND THE STATION DECK, CAPE TOWN VIA - THE SAME ROUTE. ABBOTSDALE - CAPE TOWN FROM MALMESBURY ALONG NATIONAL ROAD, AS FAR AS ROAD LEADING TO ABBOTSDALE, THEN THROUGH ABBOTSDALE AND KALBASKRAAL BACK INTO AND ALONG THE NATIONAL ROAD, TYGERVALLEY ROAD, KOEBERG ROAD, THROUGH MILNERTON AND BROOKLYN INTO MAITLAND THEN VIA VOORTREKKER ROAD, ALBERT ROAD, RUSSEL STREET, SIR LOWRY ROAD AND PIROW STREET, TO TERMINAL POINT ON THE CAPE TOWN STATION DECK. RETURNING VIA THE SAME ROUTE AS FAR AS THE TERMINAL POINT IN ABBOTSDALE, THEN BACK ONTO AND ALONG THE OLD CAPE TOWN/MALMESBURY ROAD INTO MALMESBURY. PHILADELPHIA - CAPE TOWN ******** FROM MALMESBURY ALONG THE OLD MALMESBURY/CAPE TOWN ROAD AS FAR AS THE ROAD LEADING INTO ABBOTSDALE - RETURNING TO MALMESBURY VIA THE SAME ROUTE AND THEN VIA NATIONAL ROAD, THROUGH PHILADELPHIA TO VAN SCHOORSDRIFT, THEN VTA STEELWATER AND KALKFONTEIN, BACK ONTO AND ALONG THE NATIONAL ROAD AND KOEBERG ROAD, THROUGH MILNERTON INTO MAITLAND, THEN VIA VOORTREKKER ROAD, ALBERT ROAD, RUSSEL STREET, SIR LOWRY ROAD AND PIROW STREET TO TERMINAL POINT ON THE CAPE TOWN STATION DECK. RETURNING VIA THE SAME ROUTE AS FAR AS THE TERMINAL POINT IN ABBOTSDALE THEN BACK ONTO AND ALONG THE NATIONAL ROAD INTO MALMESBURY. KALBASKRAAL - CAPE TOWN FROM MALMESBURY ALONG OLD MALMESBURY/CAPE TOWN ROAD INTO ABBOTSDALE THEN RETURNING TO AND ALONG SAME ROAD THROUGH KALBASKRAAL ONTO AND ALONG THE NATIONAL ROAD, TIGERVALLEY ROAD AND KOEBERG ROAD, THROUGH MILNERTON INTO MAITLAND THEN VIA VOORTREKKER ROAD, ALBERT ROAD, RUSSEL STREET, SIR LOWRY ROAD, PIROW STREET TO TERMINAL POINT ON THE CAPE TOWN STATION DECK. RETURNING VIA THE SAME ROUTE. MALMESBURY - CAPE TOWN (NATIONAL ROAD) *********************************** FROM MALMESBURY ALONG NATIONAL ROAD AND KOEBERG ROAD, THROUGH MILNERTON INTO MAITLAND THEN VIA VOORTREKKER ROAD, ALBERT ROAD, RUSSEL STREET, SIR LOWRY ROAD, PIROW STREET TO TERMINAL POINT ON THE CAPE TOWN STATION DECK.

RETURN VIA THE SAME ROUTE.

MAMRE - CAPE TOWN (VIA PELLA) -******** FROM MAMRE VIA MAMRE LOCAL ROAD, DARLING ROAD AND MISSION ROAD TO PELLA, BACK ONTO AND ALONG THE DARLING ROAD AND CAPE TOWN/MALMESBURY NATIONAL ROAD, ALONG NATIONAL ROAD AND KOEBERG ROAD THROUGH POTSDAM, KILLARNEY, MILNERTON AND BROOKLYN ONTO VOORTREKKER ROAD, NEWMARKET STREET, RUSSEL STREET, SIR LOWRY ROAD, PIROW STREET, OVER PIROW BRIDGE TO TERMINAL POINT ON CAPE TOWN STATION DECK. RETURN VIA THE SAME ROUTE. MAMRE - CAPE TOWN VIA PELLA, PAARL/CAPE TOWN AND MALMESBURY/CAPE TOWN NATIONAL ROAD: ** FROM MAMRE VIA LOCAL ROAD, DARLING ROAD AND MISSION ROAD INTO PELLA, THEN VIA DARLING ROAD, MALMESBURY/CAPE TOWN NATIONAL ROAD, PAARL/CAPE TOWN NATIONAL ROAD, KOEBERG ROAD, VOORTREKKER ROAD, ALBERT ROAD, NEWMARKET STREET, RUSSEL STREET, SIR LOWRY ROAD, PIROW STREET OVER PIROW BRIDGE TO CAPE TOWN STATION DECK. RETURN VIA THE SAME ROUTE. MAMRE - CAPE TOWN (VIA MELKBOSSTRAND) FROM MAMRE VIA MAMRE LOCAL ROAD AND DARLING ROAD TO ITS INTERSECTION WITH CAPE TOWN/DARLING ROAD, ALONG MELKBOSSTRAND/DARLING ROAD TO MELKBOSSTRAND, THEN ALONG THE COAST ROAD TO BLOUBERGSTRAND, THEN VIA KILLARNEY, MILNERTON AND BROOKLYN ONTO VOORTREKKER ROAD AT MAITLAND, CONTINUING ALONG VOORTREKKER ROAD, ALBERT ROAD, NEWMARKET STREET, RUSSEL STREET, SIR LOWRY ROAD, PIROW STREET OVER PIROW BRIDGE TO TERMINAL POINT ON THE CAPE TOWN STATION DECK. RETURN VIA THE SAME ROUTE. MAMRE - CAPE TOWN (VIA DASSENBERG, CHATSWORTH AND ADDERLEY ROAD) FROM MAMRE VIA SAXONWORLD, CHATSWORTH AND DASSENBERG ONTO NATIONAL ROAD, THEN VIA PHILADELPHIA, ADDERLEY ROAD, DURBANVILLE, BELLVILLE, VOORTREKKER ROAD, ALBERT ROAD, NEWMARKET STREET, RUSSEL STREET, SIR LOWRY ROAD, PIROW STREET OVER PIROW BRIDGE TO TERMINAL POINT ON THE CAPE TOWN STATION DECK. RETURN VIA THE SAME ROUTE. DARLING - MAMRE - CAPE TOWN (VIA PAARDEN EILAND) FROM TERMINAL POINT AT THE ENTRANCE TO THE TOWNSHIP AT DARLING, THROUGH MAMRE ALONG DARLING ROAD TO ITS JUNCTION WITH THE MALMESBURY/CAPE TOWN NATIONAL ROAD, THEN VIA POTSDAM, KILLARNEY, MILNERTON, KOEBERG ROAD, WYATT STREET (PAARDEN EILAND) SECTION STREET, MARINE DRIVE, TABLE BAY BOULEVARD (WOODSTOCK), LOWER CHURCH STREET, NEW MARKET STREET, RUSSEL STREET, SIR LOWRY ROAD, PIROW STREET, PIROW BRIDGE TO TERMINAL POINT ON CAPE TOWN STATION DECK. RETURN VIA THE SAME ROUTE. NYANGA/GUGULETU TO CALTEX REFINERY/POTSDAM ***** FROM NYANGA TERMINUS VIA GUGULETU AND ROADS NY6 AND NY1 TO KLIPFONTEIN ROAD THEN VIA: (A) VANGUARD DRIVE (AND LANGA) AND GUNNERS CIRCLE; AND/OR (B) NYANGA WEST ROAD, BOUNDARY ROAD, VANGUARD DRIVE, MALMESBURY NATIONAL ROAD TO CALTEX (AFRICA) LIMITED REFINERY AND POTSDAM AND RETURN VIA THE SAME ROUTE . MFULENI TO KUILS RIVER STATION VIA BLACKHEATH STATION: ROUTE A:- FROM MFULENI TOWNSHIP VIA UNNAMED ACCESS ROAD. FROM TOWNSHIP, UNNAMED ROAD, UNNAMED ROAD, UNNAMED ROAD, UNNAMED ROAD, UNNAMED ROAD, UNNAMED ROAD, MAIN ROAD, CAMPAGNE STREET, FABRIEK STREET, UNNAMED ROAD,

SAMMY ROAD, STATION ROAD. RETURN VIA THE SAME ROUTE. ROUTE B - MFULENI TO KUILS RIVER STATION VIA NOOIENSFONTEIN ROAD - FROM MFULENI TOWNSHIPS VIA UNNAMED ROAD. FROM TOWNSHIPS, UNNAMED ROAD, NOOIENSFONTEIN ROAD, RAILWAY BRIDGE, DE KUILERN STREET, MURRAY STREET, UNNAMED ROAD, SAMMY ROAD, STATION ROAD. RETURN VIA THE SAME ROUTE. ROUTE C: - MFULENI - NYANGA AND GUGULETU - FROM MFULENI VIA UNNAMED ROAD, THEN ALONG OLD STRAND - CAPE TOWN ROAD TO ITS JUNCTION WITH NATIONAL ROAD N2 AT SWARTKLIP JUNCTION. THEN VIA NATIONAL ROAD N2 AS FAR AS BORCHARDS QUARRY ROAD. THEN ALONG BORCHARDS QUARRY ROAD, NY108, OWEN DRIVE, MILLERS STREET, ZWELITSHA DRIVE, SITHANDATU AVENUE, TERMINUS STREET, NY78, NY1, NY109 TO TERMINUS AT HEIDEVELD STATION. RETURN JOURNEY VIA THE SAME ROUTE. ROUTE D - MFULENI - FAURE - FROM MFULENI VIA UNNAMED ROAD THEN ALONG OLD CAPE TOWN - STRAND ROAD AS FAR AS FAURE. RETURN VIA THE SAME ROUTE. KHAYELITSHA - SOMERSET WEST *********************** FROM KHAYELITSHA BUS TERMINUS VIA KHAYELITSHA, LINK ROAD TO SITE C (SITE SERVICE CAMP), THROUGH SITE C TO SWARTKLIP ROAD, RIGHT ONTO KUILS RIVER FREEWAY, ONTO N2 TOWARDS SOMERSET WEST, LEFT R44, RIGHT MAIN ROAD, RIGHT CHURCH STREET TO SOMERSET WEST BUS TERMINUS. RETURN OVER THE REVERSE OF THE ABOUT ROUTE. ATLANTIS ****** A) ATLANTIS - SAXONSEA (INTERNAL) FROM C/O STARKE AND C. UYS VIA C UYS, KERRIA STREET, GARDENIA STREET, OVER CHAREL UYS STREET INTO GARDENIA STREET, GROSVENORE, PALMER, MEERMIN, REYGERSDAL, CHAREL UYS, SAMPSON RIGHT AROUND WESFLEUR, ANNA LANE VIA GROSVENOR TO SAXONSEA TERMINUS AND RETURN. B) ATLANTIS - CNR HEIN AND KLIPFONTEIN ROAD, CAPE TOWN METROPOLITAN AREA ** DEPART SAXONSEA TERMINUS, GROSVENOR, ANNA LANE, BRUTUS, CHAREL UYS, REYGERSDAL, MEERMIN, PALMER AVENUE, GROSVENOR INTO GARDENIA, KERRIA, CHAREL UYS, DASSENBERG DRIVE, WESTCOAST ROAD, BLAAUWBERG (VIA TABLE VIEW SHOPPING CENTRE), KOEBERG ROAD, (VIA KILLARNEY TERMINUS), MONTAGUE DRIVE, BOSMANDAM ROAD, N7, VANGUARD DRIVE, KLIPFONTEIN ROAD, HEINS ROAD, LANSDOWNE ROAD, OTTERY ROAD, LONEDOWN ROAD, STONELANDS ROADS, SURREN ROAD, HANOVER PARK TERMINUS AND RETURN. C) ATLANTIS (WESFLEUR) - MAMRE AND RETURN ****** FROM A.D.E. VIA WILLIAM GOURLAY, CHARLES PIERS, NIEL HARE ROAD, JOHN VAN NIEKERK STREET, CHAREL UYS DRIVE, CHRISTOPHER STARKE, CHAREL UYS DRIVE, OLD MAMRE/DARLING ROAD, MAMRE MAIN ROAD, AROUND TRAFFIC CIRCLE, ENON ROAD, PARADISE ROAD, SILVERSTREAM ROAD, TO CNR. OLD MAMRE/DARLING ROAD AND RETURN. D) ATLANTIS (WESFLEUR) - MALMESBURY AND RETURN FROM A.D.E. VIA WILLIAM GOURLAY, CHARLES PIERS, NIEL HARE ROAD, JOHN VAN NIEKERK STREET, CHAREL UYS, JOHAN VAN NIEKERK STREET, CHRISTOPHER STARKE,

CHAREL UYS, MELKBOS STREET (ATLANTIS INDUSTRIA), KLEIN DASSENBERG DRIVE, N7TOWARDS KALBASKRAAL ROAD, ONTO KALBASKRAAL ROAD, N7, ABBOTSDALE ROAD, DISIA STREET, ACACIA STREET, JAKARANDA STREET, ACRELAAN, FRAISIA STREET, GARDENIA STREET, HIVICUS STREET, LEEUBEKKIE STREET, HANEKOM STREET, GARDENIA STREET, IRIS STREET, JAKARANDA STREET, ZAMIA STRAAT, MALMESBURY TERMINUS AND RETURN. TO AND FROM MITCHELLS PLAIN A) MITCHELLS PLAIN - NYANGA STATION FROM THE TERMINUS IN MITCHELLS PLAIN (TOWN CENTRE), EISLEBEN ROAD OR WELTEVREDEN ROAD, LANSDOWNE ROAD, DUINEFONTEIN ROAD, NYANGA STATION AND RETURN. B) MITCHELLS PLAIN - MANNENBERG TERMINUS MITCHELLS PLAIN TERMINUS (TOWN CENTRE), EISLEBEN ROAD OR WELTEVREDEN ROAD, LANSDOWNE ROAD, VYGEKRAAL STREET, MANENBERG TERMINUS AND RETURN. C) MITCHELLS PLAIN - BLUE WATERS HOLIDAY RESORT FROM TERMINUS IN MITCHELLS PLAIN (TOWN CENTRE), VIA SWARTKLIP ROAD TO THE MUNICIPAL OFFICE IN BLUE WATERS HOLIDAY RESORT AND RETURN. D) MITCHELLS PLAIN - SWARTKLIP INDUSTRIA FROM TERMINUS IN MITCHELLS PLAIN (TOWN CENTRE) VIA MORGENSTER TO THE TERMINUS AT SWARTKLIP INDUSTRIA AREA AND RETURN. E) MITCHELLS PLAIN - CROSSROADS ******************************** FROM TERMINUS IN MITCHELLS PLAIN (TOWN CENTRE) VIA EISLEBEN ROAD TO TERMINUS IN CROSSROADS AND RETURN. F) MITCHELLS PLAIN TERMINUS - MITCHELLS PLAIN RAILWAY STATION BETWEEN TERMINUS IN MITCHELLS PLAIN (TOWN CENTRE) AND THE RAILWAY STATION IN MITCHELLS PLAIN AND RETURN. G) MITCHELLS PLAIN INTERNAL ROUTE ******************************** LENTEGEUR STATION BUS TERMINUS, LAVENDER ROAD, MERRYDALE ROAD, SNAPDRAGON ROAD, EISLEBEN ROAD, EROS WAY, MITCHELL AVENUE, MORGENSTER ROAD, WESTGATE MALL, MORGENSTER ROAD, DAGBREEK STREET, PARK ROAD, THE CEDARS, WELTEVREDEN, SPINE ROAD, CARAVELLE ROAD, MERRYDALE ROAD, SPINE ROAD, KATDORING STREET 6TH AVENUE 7TH AVENUE, TOWN CENTRE TERMINUS AND RETURN. H) STRANDFONTEIN - BUCK ROAD TERMINUS FROM STRANDFONTEIN (SUBURB OF MITCHELLS PLAIN) VIA STRANDFONTEIN ROAD, FIFTH AVENUE TO BUCK ROAD TERMINUS AND RETURN. I) STRANDFONTEIN - HANOVER PARK TERMINUS FROM STRANDFONTEIN (SUBURB OF MITCHELLS PLAIN) VIA STRANDFONTEIN ROAD, WETTON CIRCLE, LANSDOWNE ROAD TO HANOVER PARK TERMINUS AND RETURN TO STRANDFONTEIN. J) STRANDFONTEIN - MUIZENBERG FROM STRANDFONTEIN (SUBURB OF MITCHELLS PLAIN) VIA BADEN POWELL DRIVE,

ROYAL ROAD, BEACH ROAD TO ATLANTIC ROAD TERMINUS, MUIZENBERG AND RETURN VTA THE SAME ROUTE. K) MITCHELLS PLAIN - ATHLONE INDUSTRIA FROM MITCHELLS PLAIN (TOWN CENTRE) VIA WELTEVREDEN ROAD, LANSDOWNE ROAD, VANGUARD DRIVE, NEW TURFHALL ROAD, DAVID STREET, NOLL STREET, ANGELA STREET AND CLAUDE STREET TO ATHLONE INDUSTRIA AND RETURN VIA THE SAME ROUTE. THE FOLLOWING CONDITIONS ARE IMPOSED ON THIS OPERATING LICENCE IN RESPECT OF SCHEDULED BUS SERVICES. THE OPERATING LICENCE IS ISSUED FOR A PERIOD OF FIVE YEARS OR UNTIL THE CURRENT INTERIM CONTRACT IS REPLACED BY A NEGOTIATED CONTRACT (ENTERED INTO BETWEEN THE CITY OF CAPE TOWN AND THE GOLDEN ARROW BUS SERVICES) AS CONTEMPLATED IN SECTION 41 OF THE NATIONAL LAND TRANSPORT ACT (ACT 5 OF 2009), WHICHEVER OCCURS FIRST. WHERE THE INTERIM CONTRACT BETWEEN THE PROVINCIAL GOVERNMENT AND THE OPERATING LICENCE HOLDER (INCLUDING ALL ADDENDUMS TO THIS CONTRACT) IS TERMINATED, THE OPERATING LICENCE WILL BE CANCELLED SUMMARILY. WHERE THE INTERIM CONTRACT IS AMENDED SO AS TO CHANGE THE AUTHORITY CONVEYED BY THE OPERATING LICENCE, OR TO EXTEND THE DURATION OF THE CONTRACT, THE PROVINCIAL REGULATORY ENTITY MUST AMEND THE OPERATING LICENCE ACCORDINGLY. THE SERVICE TO WHICH THE OPERATING LICENCE RELATES MUST BE PROVIDED IN ACCORDANCE WITH THE VEHICLE OPERATOR AGREEMENT ENTERED INTO BETWEEN THE PROVINCIAL GOVERNMENT AND THE OPERATING LICENCE HOLDER. CHARTER SERVICE ********* 1.FROM POINTS WITHIN A RADIUS OF 20 KM FROM THE OPERATOR'S PLACE OF BUSINESS AT CHRISTOPHER STARK ROAD, ATLANTIS TO PLACES SITUATED WITHIN AN AREA WITH A RADIUS OF 240 KILOMETRES AND RETURN. 2.FROM POINTS WITHIN A RADIUS OF 67 KM FROM THE OPERATOR'S PLACE OF BUSINESS AT 103 BOFORS CIRCLE, EPPING INDUSTRIA TO PLACES SITUATED WITHIN AN AREA WITH A RADIUS OF 240 KILOMETRES AND RETURN. 3. FROM POINTS WITHIN THE MAGISTERIAL DISTRICTS OF BELLVILLE, CAPE TOWN, SIMONSTOWN, WYNBERG, GOODWOOD, KUILS RIVER AND BRACKENFELL TO PLACES SITUATED WITHIN AN AREA WITH A RADIUS OF 240 KILOMETRES AND RETURN 4. FROM POINTS WITHIN A RADIUS OF 20KM FROM MAMRE TO PLACES SITUATED WITHIN AN AREA WITH A RADIUS OF 240 KILOMETRES AND RETURN. CONVEYANCE BY TENDER OR CONTRACT: ***************************** CONVEYANCE UNDERTAKEN AS AND WHEN REQUIRED - THE CONVEYANCE BY CONTRACT OR AGREEMENT WITH ANY INDUSTRIAL OR COMMERCIAL CONCERN ON THE FOLLOWING ROUTES: (A) WITHIN THE MAGISTERIAL DISTRICT OF THE CAPE, BELLVILLE, WYNBERG, GOODWOOD, KUILS RIVER AND SIMONSTOWN OF THE EMPLOYEES IN THE EMPLOY OF SUCH CONCERN BETWEEN RESIDENTIAL AREA AND PLACE OF EMPLOYMENT WITHIN THE MAGISTERIAL DISTRICTS OF THE CAPE, BELLVILLE, WYNBERG, GOODWOOD, KUILS RIVER AND SIMONSTOWN ALONG ANY EXISTING BUS ROUTE OPERATED BY THE HOLDER OR ALONG ANY COMBINATION OF SUCH ROUTES WITH A DEVIATION FROM OR TO POINTS SITUATED ON EXISTING BUS ROUTES TO OR FROM POINTS SITUATED WITHIN A RADIUS

OF 3 KM FROM SUCH ROUTES AND RETURN. TIMETABLE: AS AND WHEN REQUIRED. SCALE OF CHARGES: AS CONTRACTED (B) PERSONS ATTENDING SOCIAL FUNCTIONS OR OTHER PLACES OF AMUSEMENT OR SIGHTSEEING TOURS TO PLACES OF INTEREST OR ATTENDING PICNICS AND SPORTS. FROM ANY PLACE SITUATED NOT MORE THAN 2KM FROM ANY OTHER PLACE SITUATED NOT MORE THAN 2 KM FROM AN EXISTING AUTHORISED ROUTE OF THE HOLDER. (C) PERSONS ATTENDING HOSPITALS OR CLINICS FOR THE PURPOSE OF RECEIVING MEDICAL TREATMENT OR UNDERGOING MEDICAL EXAMINATIONS FROM ANY PLACE SITUATED NOT MORE THAN 2 KM FROM ANY EXISTING AUTHORISED ROUTE OR THE HOLDER TO HOSPITALS OR CLINICS SITUATED NOT MORE THAN 2KM FROM AN EXISTING AUTHORISED ROUTE OF THE HOLDER AND RETURN. GENERIC CONDITIONS IMPOSED ON THIS OPERATING LICENCE IN TERMS OF SECTION 57(5) OF THE NLTA 5/2009: A).THAT THE SERVICE AUTHORIZED BY THE OPERATING LICENCE IS PROVIDED WITH Α VEHICLE THAT IS AT ALL TIMES COMPLIANT WITH THE CONDITIONS OF THE NATTONAL. ROAD TRAFFIC ACT (93 OF 1996) AND THE NATIONAL LAND TRANSPORT ACT (ACT 5 OF 2009). B).THAT THE SERVICE AUTHORIZED BY THE OPERATING LICENCES IS AT ALL TIMES PROVIDED IN A MANNER THAT IS SAFE FOR PASSENGERS AND THAT PASSENGERS ARE AΤ ALL TIMES TREATED WITH RESPECT AND DIGNITY. C). THAT THE OPERATING LICENCE ONLY BE USED IN RESPECT OF THE VEHICLE SPECIFIED THEREIN. D).THE OPERATOR MUST ENSURE THAT THE DRIVER OF THE VEHICLE SPECIFIED IN THE OPERATING LICENCE IS PROPERLY LICENCED AND HOLD THE REQUIRED PROFESSIONAL DRIVING PERMIT (PRDP). E).THAT THE OPERATOR AND HIS OR HER AUTHORISED EMPLOYEES ALWAYS MAINTAIN GOOD RELATIONS WITH THE GOVERNMENT DEPARTMENTS. F). THE OPERATOR OR HIS OR HER AUTHORISED EMPLOYEES MAY NOT THREATEN OR INTIMIDATE ANY PERSON OR FELLOW OPERATORS. G).WHERE THE OPERATOR OR HIS OR HER AUTHORISED EMPLOYEES IS INVOLVED IN VIOLENT CONFRONTATIONS, THE OPERATING LICENCE WILL BE SUMMARILY CANCELLED USING THE PROVISIONS OF SECTION 79 OF THE NLTA. H).THE OPERATOR AND HIS OR HER AUTHORISED EMPLOYEES MAY NOT DISRUPT ANY GOVERNMENT MEETINGS. I). THE VEHICLE SPECIFIED IN THIS OPERATING LICENCE IS REGISTERED IN THE NAME OF THE OPERATING LICENCE HOLDER J).A DUPLICATE ORIGINAL OPERATING LICENCE MARKED "FOR THE FILE" HAS BEEN ISSUED FOR THE SAME VEHICLE. THE SERIAL NUMBER OF THIS FACE VALUE DOCUMENT IS 3440602. THIS DUPLICATE DOCUMENT MUST BE KEPT IN A SAFE PLACE BY THE OPERATOR (NOT IN THE VEHICLE) AND CANNOT BE USED TO PROVIDE ANY FORM OF PUBLIC TRANSPORT SERVICE. K.WHERE THE ORIGINAL OPERATING LICENCE "MARKED FOR THE VEHICLE" IS LOST OR DAMAGED, THE HOLDER MUST IMMEDIATELY APPLY FOR A DUPLICATE OPERATING LICENCE. THE DUPLICATE ORIGINAL OPERATING LICENCE MARKED "FOR THE FILE" MAY HOWEVER BE USED BY THE OPERATOR DURING COURT CASES TO SHOW THAT THE VEHICLE IS LINKED TO A VALID OPERATING LICENCE.

L).WHERE THE DUPLICATE ORIGINAL OPERATING LICENCE MARKED "FOR THE FILE" TS USED TO PROVIDE A PUBLIC TRANSPORT SERVICE WITH A VEHICLE NOT SPECIFIED THEREIN (DIFFERENT REGISTRATION, CHASSIS OR ENGINE NUMBER), THE OPERATING LICENCE WILL BE SUMMARILY WITHDRAWN USING THE PROVISIONS OF SECTION 79 OF THE NATIONAL LAND TRANSPORT ACT (ACT NO.5 OF 2009). IN SUCH CASES, THE OPERATOR WILL HAVE TO SURRENDER BOTH ORIGINAL OPERATING LICENCES AS WELL AS DISTINGUISHING MARKS RELATING TO THE SERVICE. OP.8246970. (2) G.A.B.S. (PTY) LTD ID NO 920123407. (3) DISTRICT: GANYESA. POSTAL ADDRESS: P.O. BOX 1795, CAPE TOWN, 8000. (4) NEW APPLICATION. (5) 1 X 91 PASSENGERS. (6) THE CONVEYANCE OF PERSONS ON A PARTICULAR BUS ROUTE. (7) AUTHORITY: BUS ROUTES: ******** PASSENGERS AND THEIR PERSONAL EFFECTS, LUGGAGE AND PARCELS WITHIN THE MAGISTERIAL DISTRICTS OF THE CAPE, WYNBERG, BELLVILLE, SIMONSTOWN, GOODWOOD AND KUILSRIVER AND PASSENGERS AND THEIR PERSONAL EFFECTS, LUGGAGE AND PARCELS OVER THE FOLLOWING ROUTES CITY - BLOUBERG - MELKBOSSTRAND - FROM RIEBEECK STREET, ADDERLEY STREET, HEERENGRACHT, HERTZOG BOULEVARD, PIROW STREET, NATIONAL ROAD, MARINE DRIVE, PAARDEN ISLAND ROAD, CARLISLE STREET, NEPTUNE STREET, SERVICE ROAD, SECTION STREET, KOEBERG ROAD TO KILLARNEY, THEN BLOUBERG MAIN ROAD, OTTO DU PLESSIS DRIVE, SIR DAVID BAIRD DRIVE, BLOUBERG, THEN ALONG SIR BAIRD DRIVE, OTTO DU PLESSIS DRIVE, 11TH AVENUE (MELKBOSSTRAND), MOSTERT STREET, TO TERMINUS ΙN 6TH AVENUE: RETURNING VIA 6TH AVENUE, OTTO DU PLESSIS DRIVE, THEN SAME ROUTE AS FAR AS HEERENGRACHT, HANS STRIJDOM AVENUE, LONG STREET TO RIEBEECK STREET. SCOTTSDENE (KRAAIFONTEIN) - HOCROFT FARM - DURBANVILLE FROM SCOTTSDENE (KRAAIFONTEIN) ALONG THE OLD PAARL ROAD LEFT INTO AND ALONG THE FISANTEKRAAL - AGTER PAARL ROAD THEN LEFT INTO AND ALONG THE MALMESBURY - DURBANVILLE ROAD TO A TERMINAL POINT IN DURBANVILLE. RETURN VIA THE SAME ROUTE. BELLVILLE STATION - KRAAIFONTEIN - SCOTTSDENE AND DE NOVO FROM BLANCKENBERG STREET AND/OR CHARL MALAN STREET ALONG RAILWAY STREET, WILSHAMER STREET, CHARL MALAN STREET, DURBAN STREET, VOORTREKKER ROAD, OLD PAARL ROAD, AS FAR AS DE NOVO - RETURNING VIA OLD PAARL ROAD, VOORTREKKER ROAD, DURBAN STREET, RAILWAY STREET, BLANCKENBERG STREET AND WILSHAMMER STREET TO CHARL MALAN STREET. BELLVILLE STATION - BLACKHEATH - LAYMORE FARM FROM BELLVILLE STATION, VIA SOUTH STREET, BLANCKENBERG STREET, WILSHAMMER STREET, CHARL MALAN STREET, VOORTREKKER ROAD, STRAND ROAD, STATION ROAD ΤO KUILS RIVER STATION, RETURNING TO STRAND ROAD AND CONTINUING AS FAR AS: A. JUNCTION OF WIMBLEDON ROAD, THEN ALONG WIMBLEDON ROAD TO B.M.C. MOTOR COMPANY WORKS, RETURNING VIA SAME ROUTE TO BELLVILLE STATION. B. LAYMORE FARM, RETURNING VIA SAME ROUTE TO BELLVILLE STATION. EERSTE RIVER - KLEINVLEI ******************* FROM EERSTE RIVER STATION VIA THE STRAND ROAD THEN ALONG KLEINVLEI STREET AND KEEROM STREET TO A POINT AT THE END OF THE EXISTING KEEROM STREET NEAR ITS INTERSECTION WITH PROTEA AVENUE. RETURN VIA THE SAME ROUTE TO EERSTE RIVER STATION. MOWBRAY - CALTEX REFINERY - POTSDAM ***** FROM MOWBRAY VIA DURBAN ROAD, KLIPFONTEIN ROAD, ATHLONE, KLIPFONTEIN ROAD. VANGUARD DRIVE, GUNNERS CIRCLE, VANGUARD DRIVE AND BOUNDARY ROAD AND MALMESBURY NATIONAL ROAD (N7), TO CALTEX (AFRICA) LIMITED REFINERY AND POTSDAM. KILLARNEY - NUCLEAR POWER STATION AT DUINEFONTEIN FROM THE CAMBRIDGE HOTEL, MILNERTON VIA KOEBERG ROAD TO KILLARNEY THEN VIA BLOUBERG MAIN ROAD, OTTO DU PLESSIS DRIVE, SIR DAVID BAIRD DRIVE, BLOUBERG THEN ALONG SIR DAVID BAIRD DRIVE, OTTO DU PLESSIS DRIVE, 11TH AVENUE (MELKBOSSTRAND) MOSTERT STREET AS FAR AS MELKBOSSTRAND TERMINUS IN 6TH AVENUE THEN ALONG THE DUINEFONTEIN ROAD AS FAR AS THE NUCLEAR POWER STATION AT DUINEFONTEIN. RETURN VIA THE SAME ROUTE. HANOVER PARK - FIRGROVE (DIRECT) ************************* FROM FIRGROVE STATION ROAD, INTO VOORTREKKER ROAD PASS FAURE STATION, LEFT INTO THE STELLENBOSCH NATIONAL ROAD, RIGHT INTO OLD STRAND ROAD, LEFT INTO THE KUILS RIVER NATIONAL ROAD, RIGHT INTO THE SWARTKLIP ROAD, OVER THE RAILWAY CROSSING TO CROSSROADS AT PHILIPPI. ALONG LANSDOWNE ROAD INTO HANOVER PARK AVENUE, SURRAN ROAD, STONELANDS ROAD, LONSTON ROAD, TO A TERMINAL POINT IN LANSPORT ROAD, HANOVER PARK TERMINUS. RETURN VIA THE SAME ROUTE. FIRGROVE - HANOVER PARK (VIA COAST ROAD) ************************************ FROM FIRGROVE STATION VIA OLD STRAND ROAD LEFT INTO AND ALONG STELLENBOSCH ROAD OVER NATIONAL ROAD (N2) BRIDGE INTO THE COASTAL ROAD (BADEN POWELL DRIVE) RIGHT INTO AND ALONG SWARTKLIP ROAD LEFT INTO LANSDOWNE ROAD RIGHT INTO HEIN ROAD LEFT INTO LANSDOWNE ROAD AS FAR AS HANOVER PARK TERMINUS. RETURN VIA THE SAME ROUTE. DASSENBERG - KILLARNEY FROM DASSENBERG - SIDING AND CHATSWORTH ALONG THE LOCAL ROAD TO ITS INTERSECTION WITH CAPE TOWN/MALMESBURY NATIONAL ROAD (N7) ALONG THE NATIONAL ROAD TO ITS INTERSECTION WITHIN THE ROAD LEADING TO POTSDAM. THROUGH POTSDAM TO AN INTERCHANGE POINT AT KILLARNEY. RETURN VIA SAME ROUTE .

KILLARNEY - HANOVER PARK

No. 35418 477

****************** FROM KILLARNEY VIA KOEBERG ROAD, PLATTERKLOOF ROAD, MALMESBURY NATIONAL ROAD (N7), VANGUARD DRIVE, HEIN ROAD AND LANSDOWNE ROAD TO HANOVER PARK TERMINUS. RETURN VIA SAME ROUTE. DASSENBERG SIDING - CAPE TOWN VIA NATIONAL ROAD FROM DASSENBERG SIDING VIA CHATSWORTH AND GROENRIVIER ONTO AND ALONG THE NATIONAL ROAD (N7), KOEBERG ROAD, VOORTREKKER ROAD, ALBERT ROAD, RUSSEL STREET, SIR LOWRY ROAD, PIROW STREET OVER PIROW BRIDGE TO TERMINAL POINT ON THE CAPE TOWN GOLDEN ACRE. RETURN VIA THE SAME ROUTE, SUBJECT TO THE CONDITION THAT ON THE FORWARD JOURNEY TO CAPE TOWN NO PASSENGERS BE PICKED UP ALONG THE NATIONAL ROAD (N7) AND ON THE RETURN JOURNEY FROM CAPE TOWN NO PASSENGERS BE SET DOWN ALONG THE NATIONAL ROAD (N7). MALMESBURY ROUTE DESCRIPTION: ************************* A) MALMESBURY VIA ABBOTSDALE/KILLARNEY - CAPE TOWN DEPART MALMESBURY TERMINUS IN ZAMIA STREET, LEFT JAKARANDA, LEFT UNKNOWN STREET, LEFT IRIS, RIGHT GARDENIA, RIGHT HANEKOM, LEFT LEEUBEKKIE, LEFT HIVICUS, RIGHT GARDENIA, LEFT FRAISIA, LEFT ACRELAAN, RIGHT JAKARANDA, RIGHT ACACIA, LEFT DISIA, RIGHT ABBOTSDALE ROAD, LEFT N7, RIGHT POTSDAM, KOEBERG ROAD, (VIA KILLARNEY) KOEBERG ROAD, RIGHT VOORTREKKER ROAD, RIGHT AROUND SALT RIVER TRAFFIC CIRCLE INTO ALBERT ROAD, NEWMARKET ROAD, STRAND STREET EXT., LEFT BUITEKANT STREET TO CAPE TOWN, GOLDEN ACRE. B) CAPE TOWN - MALOMESBURY VIA KILLARNEY/ABBOTSDALE DEPART FROM CAPE GOLDEN ACRE, TO BUITEKANT STREET RIGHT STRAND STREET EXT, NEWMARKET ROAD, ALBERT ROAD, INTO SALT RIVER TRAFFIC CIRCLE ARUND LEFT VOORTREKKER ROAD, LEFT KOEBERG ROAD (VIA KILLARNEY) KOEBERG ROAD, POTSDAM, LEFT N7 RIGHT ABBOTDALE ROAD, LEFT DISIA, RIGHT ACACIA, LEFT JAKARANDA, LEFT ACRELAAN RIGHT FRAISIA RIGHT GARDENIA LEFT HIVICUS, RIGHT LEEUBEKKIE RIGHT HANEKOM LEFT GARDENIA, LEFT IRIS, RIGHT UNKNOWN STREET, RIGHT JAKARANDA, RIGHT ZAMIA STREET, TO MALMESBURY TERM. C) CAPE TOWN - WESBANK (MALMESBURY) VIA KILLARNEY/ABBOTSDALE DEPART FROM CAPE TOWN TO BUITEKANT STREET RIGHT, RIGHT STRAND STREET EXT., NEWMARKET ROAD, ALBERT ROAD, INTO SALT RIVER TRAFFIC CIRCLE AROUND LEFT VOORTREKKER ROAD, LEFT KOEBERG (VIA KILLARNEY) KOEBERG ROAD, POTSDAM, LEFT N7 RIGHT ABBOTSDALE ROAD, LEFT DISIA, RIGHT ACACIA, LEFT JAKARANDA, LEFT ACRELAAN, RIGHT FRAISIA, RIGHT GARDENIA, LEFT HIVICUS, RIGHT LEEUBEKKIE, RIGHT HANEKOM, LEFT GARDENIA, LEFT IRIS, RIGHT UNKNOWN STREET, RIGHT JAKARANDA, RIGHT ZAMIA STREET, IN VIA MALMESBURY TERM VIA IRIS ROAD, ALPHA, RIGHT MYRTLE ROAD, RIGHT THEN WESTBANK PARKING AREA. D) WESBANK (MALMESBURY) - CAPE TOWN VIA ABBOTSDALE/KILLARNEY DEPART FROM WESBANK PARKING AREA, THEN LEFT MYRTLE ROAD, RIGHT ALPHA, IRIS ROAD VIA MALMESBURY TERMINUS IN ZAMIA STREET, LEFT JAKARANDA, LEFT UNKNOWN STREET, LEFT IRIS, RIGHT GARDENIA, RIGHT HANEKOM, LEFT LEEUBEKKIE, LEFT


HIVICUS, RIGHT GARDENIA, LEFT FRAISIA, LEFT ACRELAAN, RIGHT JAKARANDA, RIGHT ACACIA, LEFT DISIA, RIGHT ABBOTSDALE ROAD, LEFT N7, RIGHT POTSDAM, KOEBERG ROAD, (VIA KILLLARNEY) KOEBERG ROAD, RIGHT VOORTREKKER ROAD, RIGHT AROUND SALT RIVER TRAFFIC CIRCLE INTO ALBERT ROAD, NEWMARKET ROAD, STRAND STREET EXT., LEFT BUITEKANT STREET TO CAPE TOWN GOLDEN ACRE. E) MALMESBURY - A.D.E. VIA ABBOTSDALE/KALBASKRAAL/ATLANTIS IND DEPART MALMESBURY TERMINUS IN ZAMIA STREET, LEFT JAKARANDA, LEFT UNKNOWN STREET, LEFT IRIS, RIGHT GARDENIA, RIGHT HANEKOM, LEFT LEEUBEKKIE, LEFT HIVICUS, RIGHT GARDENIA, LEFT FRAISIA, LEFT ACRELAAN, RIGHT JAKARANDA, RIGHT ACACIA, LEFT DISIA, RIGHT ABBOTSDALE ROAD, LEFT N7, LEFT INTO KALBASKRAAL ROAD, THEN RETURN VIA KALBASKRAAL ROAD TOWARDS N7, THEN TURN LEFT ONTO N7, RIGHT KLEIN DASSENBERG DRIVE, RIGHT MELKBOS (ATLANTIS IND), LEFT CHRISTOPHER STARKE, THEN ACROSS CHAREL UYS INTO CHRISTOPHER STARKE, LEFT JOHN VAN NIEKERK, THEN OVER CHAREL UYS INTO JOHAN VAN NIEKERK, THEN RIGHT NEIL HARE, RIGHT CHARLES PIERS, RIGHT VIA WILLIAM GOURLAY TO A.D.E. F) A.D.E. MALMESBURY VIA ATLANTIS IND/KALBASKRAAL/ABBOTSDALE DEPART FROM A.D.E. TO GOURLAY WILLIAM VIA LEFT CHARLES PIERS, LEFT NEIL HARE, THEN LEFT JOHN VAN NIEKERK, INTO CHAREL UYS, THEN OVER JOHAN VAN NIEKERK, CHRISTOPHER STARKE, INTO CHAREL UYS, THEN CHRISTOPHER STARKE, RIGHT (ATLANTIS IND) MELKBOS LEFT KLEIN DASSENBERG DRIVE, LEFT N7 ONTO TURN RIGHT N7 RIGHT TOWARDS KALBASKRAAL ROAD, VIA THEN RETURN RIGHT ABBOTSDALE ROAD, LEFT DISIA, RIGHT ACACIA, LEFT JAKARANDA, LEFT ACRELAAN, RIGHT FRAISIA, RIGHT GARDENIA, LEFT HIVICUS, RIGHT LEEUBEKKIE RIGHT HANEKOM, LEFT GARDENIA, LEFT IRIS, RIGHT UNKNOWN STREET, JAKARANDA, RIGHT ZAMIA STREET, TO MALMESBURY TERM. G) MALMESBURY VIA ABBOTSDALE/KALBASKRAAL/KILLARNEY - CAPE TOWN DEPART MALMESBURY TERMINUS IN ZAMIA STREET, LEFT JAKARANDA, LEFT UNKNOWN STREET, LEFT IRIS, RIGHT GARDENIA, RIGHT HANEKOM, GARDENIA, RIGHT HANEKOM, LEFT LEEUBEKKIE, LEFT HIVICUS, RIGHT GARDENIA, LEFT FRAISIA, LEFT ACRELAAN, RIGHT JAKARANDA, RIGHT ACACIA, LEFT DISIA, RIGHT ABBOTSDALE ROAD, LEFT Ν7, RIGHT POTSDAM, KOEBERG ROAD, (VIA KILLARNEY) KOEBERG ROAD, RIGHT VOORTREKKER ROAD, RIGHT AROUND SALT RIVER TRAFFIC CIRCLE INTO ALBERT ROAD, NEWMARKET ROAD, STRAND STREET EXT., LEFT BUITEKANT STREET TO CAPE TOWN GOLDEN ACRE. H) CAPE TOWN - MALMESBURY VIA KILLARNEY / KALBASKRAAL / ABBOTSDALE DEPART FROM CAPE TOWN GOLDEN ACRE TO BUITEKANT STREET, RIGHT STRAND STREET, EXT NEWMARKET ROAD, ALBERT ROAD, INTO SALT RIVER TRAFFIC CIRCLE AROUND LEFT VOORTREKKER ROAD, LEFT KOEBERG ROAD, (VIA KILLARNEY) KOEBERG ROAD, POTSDAM LEFT N7 RIGHT ABBOTSDALE ROAD, LEFT DISIA LEFT JARKANDA, RIGHT ACRELAAN, RIGHT FRAISIA, RIGHT GARDENIA LEFT HIVICUS, RIGHT LEEUBEKKIE, RIGHT HANEKOM, LEFT GARDENIA, LEFT IRIS RIGHT UNKNOWN STREET, RIGHT JAKARANDA, RIGHT ZAMIA STREET, TO MALMESBURY TERM. I) MALMESBURY - PHILIDELHIA *****

DEPART MALMESBURY TERMINUS VIA MALMESBURY MAIN ROAD, LEFT OLD MAMRE/DARLING ROAD, LEFT PHILAPDELPHIA ROAD TO PHILADELPHIA TERMINUS. J) PHILADELPHIA - MALMESBURY DEPART FROM RIGHT PHILAPDELPHIA ROAD TO PHILADELPHIA TERMINUS, RIGHT OLD MAMRE/DARLING ROAD, MALMESBURY TERMINUS VIA MALMESBURY MAIN ROAD. K) MALMESBURY - DASSENBERG VIA ABBOTSDALE/KALBASKRAAL DEPART MALMESBURY TERMINUS IN ZAMIA STREET, LEFT JAKARANDA, LEFT UNKNOWN STREET, LEFT IRIS, RIGHT GARDENIA, RIGHT HANEKOM, LEFT LEEUBEKKIE, LEFT HIVICUS, RIGHT GARDENIA, LEFT FRAISIA, LEFT ACRELAAN, RIGHT JAKARANDA, RIGHT ACACIA, LEFT DISIA, RIGHT ABBOTSDALE ROAD, RIGHT N7 LEFT DASSENBERG MAIN ROAD TO DASSENBERG TERMINUS L) DASSENBERG - MALMESBURY ****** DEPART FROM DASSENBERG TERM TO DASSEBERG MAIN ROAD, RIGHT DARLING ROAD/OLD MAMRE INTO MALMESBURY ROAD, VIA MALMESBURY. M) MALMESBURY - DASSENBERG DEPART MALMESBURY TERMINUS VIA MALMESBURY ROAD LEFT INTO OLD MAMRE/DARLING ROAD, LEFT DASSENBERG MAIN ROAD TO DASSENBERG TERMINUS. N) CHATSWORTH VIA DASSENBERG - MALMESBURY DEPART CHATSWORTH TERMINUS IN QUEENS ROAD, LEFT HUDSONSEN ROAD, RIGHT 1ST AVENUE, LEFT MALMESBURY ROAD, RIGHT LINKS, RIGHT MOUNTVIEW ROAD, RIGHT 2ND AVENUE, LEFT ABBOT STREET, RIGHT 5TH AVENUE INTO CHATSWORTH MAIN ROAD, LEFT DASSENBERG MAIN ROAD, LEFT N7, VIA MALMESBURY ROAD TO MALMESBURY TERMINUS. O) MALMESBURY - CHATSWORTH VIA DASSENBERG DEPART FROM MALMESBURY TERMINUS TO MALMESBURY ROAD VIA N7 RIGHT DASSENBERG MAIN ROAD, RIGHT CHARTWORTH MAIN ROAD, INTO 5TH AVENUE, LEFT ABBOT STREET, RIGHT 2ND AVENUE LEFT MOUNTVIEW ROAD LEFT LINKS, LEFT MALMESBURY ROAD, RIGHT 1ST AVENUE, LEFT HUDSONSEN ROAD, RIGHT QUEENS ROAD, IN CHATWORTH TERM. P) DARLING - MALMESBURY ***** DEPART DARLING TERMINUS IN 17TH AVENUE, LEFT DURBAN ROAD, LEFT CALEDON, RIGHT CHURCH STREET, LEFT INTO OLD MAMRE/DARLING STREET, LEFT MALMESBURY ROAD TO TERMINUS. Q) MALMESBURY - DARLING ****************** DEPART FROM TERMINUS TO MALMESBURY RIGHT DARLING/OLD MAMRE INTO RIGHT CHURCH STREET LEFT CALEDON, RIGHT DURBAN ROAD, RIGHT 17TH AVENUE DARLING TERMINUS. MALMESBURY - CAPE TOWN NOT MORE THAN 15 RESIDENTS OF MALMESBURY AND KALBASKRAAL AND RESIDENTS OF MALMESBURY, ABBOTSDALE, KALBASKRAAL AND VAN SCHOORSDRIF - EMPLOYED OR AT SCHOOL IN CAPE TOWN AND VICINITY - BETWEEN WESBANK, MALMESBURY AND THE

STATION DECK, CAPE TOWN VIA - THE SAME ROUTE.

ABBOTSDALE - CAPE TOWN ***** FROM MALMESBURY ALONG NATIONAL ROAD, AS FAR AS ROAD LEADING TO ABBOTSDALE, THEN THROUGH ABBOTSDALE AND KALBASKRAAL BACK INTO AND ALONG THE NATIONAL ROAD, TYGERVALLEY ROAD, KOEBERG ROAD, THROUGH MILNERTON AND BROOKLYN INTO MAITLAND THEN VIA VOORTREKKER ROAD, ALBERT ROAD, RUSSEL STREET, SIR LOWRY ROAD AND PIROW STREET, TO TERMINAL POINT ON THE CAPE TOWN STATION DECK. RETURNING VIA THE SAME ROUTE AS FAR AS THE TERMINAL POINT IN ABBOTSDALE, THEN BACK ONTO AND ALONG THE OLD CAPE TOWN/MALMESBURY ROAD INTO MALMESBURY. PHILADELPHIA - CAPE TOWN FROM MALMESBURY ALONG THE OLD MALMESBURY/CAPE TOWN ROAD AS FAR AS THE ROAD LEADING INTO ABBOTSDALE - RETURNING TO MALMESBURY VIA THE SAME ROUTE AND THEN VIA NATIONAL ROAD, THROUGH PHILADELPHIA TO VAN SCHOORSDRIFT, THEN VIA STEELWATER AND KALKFONTEIN, BACK ONTO AND ALONG THE NATIONAL ROAD AND KOEBERG ROAD, THROUGH MILNERTON INTO MAITLAND, THEN VIA VOORTREKKER ROAD, ALBERT ROAD, RUSSEL STREET, SIR LOWRY ROAD AND PIROW STREET TO TERMINAL POINT ON THE CAPE TOWN STATION DECK. RETURNING VIA THE SAME ROUTE AS FAR AS THE TERMINAL POINT IN ABBOTSDALE THEN BACK ONTO AND ALONG THE NATIONAL ROAD INTO MALMESBURY. KALBASKRAAL - CAPE TOWN FROM MALMESBURY ALONG OLD MALMESBURY/CAPE TOWN ROAD INTO ABBOTSDALE THEN RETURNING TO AND ALONG SAME ROAD THROUGH KALBASKRAAL ONTO AND ALONG THE NATIONAL ROAD, TIGERVALLEY ROAD AND KOEBERG ROAD, THROUGH MILNERTON INTO MAITLAND THEN VIA VOORTREKKER ROAD, ALBERT ROAD, RUSSEL STREET, SIR LOWRY ROAD, PIROW STREET TO TERMINAL POINT ON THE CAPE TOWN STATION DECK. RETURNING VIA THE SAME ROUTE. MALMESBURY - CAPE TOWN (NATIONAL ROAD) ***** FROM MALMESBURY ALONG NATIONAL ROAD AND KOEBERG ROAD, THROUGH MILNERTON INTO MAITLAND THEN VIA VOORTREKKER ROAD, ALBERT ROAD, RUSSEL STREET, SIR LOWRY ROAD, PIROW STREET TO TERMINAL POINT ON THE CAPE TOWN STATION DECK. RETURN VIA THE SAME ROUTE. MAMRE - CAPE TOWN (VIA PELLA) -*********************** FROM MAMRE VIA MAMRE LOCAL ROAD, DARLING ROAD AND MISSION ROAD TO PELLA, BACK ONTO AND ALONG THE DARLING ROAD AND CAPE TOWN/MALMESBURY NATIONAL ROAD, ALONG NATIONAL ROAD AND KOEBERG ROAD THROUGH POTSDAM, KILLARNEY, MILNERTON AND BROOKLYN ONTO VOORTREKKER ROAD, NEWMARKET STREET, RUSSEL STREET, SIR LOWRY ROAD, PIROW STREET, OVER PIROW BRIDGE TO TERMINAL POINT ON CAPE TOWN STATION DECK. RETURN VIA THE SAME ROUTE. MAMRE - CAPE TOWN VIA PELLA, PAARL/CAPE TOWN AND MALMESBURY/CAPE TOWN NATIONAL ROAD: * * FROM MAMRE VIA LOCAL ROAD, DARLING ROAD AND MISSION ROAD INTO PELLA, THEN VIA DARLING ROAD, MALMESBURY/CAPE TOWN NATIONAL ROAD, PAARL/CAPE TOWN NATIONAL ROAD, KOEBERG ROAD, VOORTREKKER ROAD, ALBERT ROAD, NEWMARKET STREET, RUSSEL STREET, SIR LOWRY ROAD, PIROW STREET OVER PIROW BRIDGE TO CAPE TOWN STATION DECK. RETURN VIA THE SAME ROUTE. MAMRE - CAPE TOWN (VIA MELKBOSSTRAND)





FROM MAMRE VIA MAMRE LOCAL ROAD AND DARLING ROAD TO ITS INTERSECTION WITH CAPE TOWN/DARLING ROAD, ALONG MELKBOSSTRAND/DARLING ROAD TO MELKBOSSTRAND. THEN ALONG THE COAST ROAD TO BLOUBERGSTRAND, THEN VIA KILLARNEY, MILNERTON AND BROOKLYN ONTO VOORTREKKER ROAD AT MAITLAND, CONTINUING ALONG VOORTREKKER ROAD, ALBERT ROAD, NEWMARKET STREET, RUSSEL STREET, SIR LOWRY ROAD, PIROW STREET OVER PIROW BRIDGE TO TERMINAL POINT ON THE CAPE TOWN STATION DECK. RETURN VIA THE SAME ROUTE. MAMRE - CAPE TOWN (VIA DASSENBERG, CHATSWORTH AND ADDERLEY ROAD) FROM MAMRE VIA SAXONWORLD, CHATSWORTH AND DASSENBERG ONTO NATIONAL ROAD, THEN VIA PHILADELPHIA, ADDERLEY ROAD, DURBANVILLE, BELLVILLE, VOORTREKKER ROAD, ALBERT ROAD, NEWMARKET STREET, RUSSEL STREET, SIR LOWRY ROAD, PIROW STREET OVER PIROW BRIDGE TO TERMINAL POINT ON THE CAPE TOWN STATION DECK. RETURN VIA THE SAME ROUTE. DARLING - MAMRE - CAPE TOWN (VIA PAARDEN EILAND) FROM TERMINAL POINT AT THE ENTRANCE TO THE TOWNSHIP AT DARLING, THROUGH MAMRE ALONG DARLING ROAD TO ITS JUNCTION WITH THE MALMESBURY/CAPE TOWN NATIONAL ROAD, THEN VIA POTSDAM, KILLARNEY, MILNERTON, KOEBERG ROAD, WYATT STREET (PAARDEN EILAND) SECTION STREET, MARINE DRIVE, TABLE BAY BOULEVARD (WOODSTOCK), LOWER CHURCH STREET, NEW MARKET STREET, RUSSEL STREET, SIR LOWRY ROAD, PIROW STREET, PIROW BRIDGE TO TERMINAL POINT ON CAPE TOWN STATION DECK. RETURN VIA THE SAME ROUTE. NYANGA/GUGULETU TO CALTEX REFINERY/POTSDAM FROM NYANGA TERMINUS VIA GUGULETU AND ROADS NY6 AND NY1 TO KLIPFONTEIN ROAD THEN VIA: (A) VANGUARD DRIVE (AND LANGA) AND GUNNERS CIRCLE; AND/OR (B) NYANGA WEST ROAD, BOUNDARY ROAD, VANGUARD DRIVE, MALMESBURY NATIONAL ROAD TO CALTEX (AFRICA) LIMITED REFINERY AND POTSDAM AND RETURN VIA THE SAME ROUTE. MFULENI TO KUILS RIVER STATION VIA BLACKHEATH STATION: ROUTE A:- FROM MFULENI TOWNSHIP VIA UNNAMED ACCESS ROAD. FROM TOWNSHIP, UNNAMED ROAD, UNNAMED ROAD, UNNAMED ROAD, UNNAMED ROAD, UNNAMED ROAD, UNNAMED ROAD, MAIN ROAD, CAMPAGNE STREET, FABRIEK STREET, UNNAMED ROAD, SAMMY ROAD, STATION ROAD. RETURN VIA THE SAME ROUTE. ROUTE B - MFULENI TO KUILS RIVER STATION VIA NOOIENSFONTEIN ROAD - FROM MFULENI TOWNSHIPS VIA UNNAMED ROAD. FROM TOWNSHIPS, UNNAMED ROAD, NOOIENSFONTEIN ROAD, RAILWAY BRIDGE, DE KUILERN STREET, MURRAY STREET, UNNAMED ROAD, SAMMY ROAD, STATION ROAD. RETURN VIA THE SAME ROUTE. ROUTE C: - MFULENI - NYANGA AND GUGULETU - FROM MFULENI VIA UNNAMED ROAD, THEN ALONG OLD STRAND - CAPE TOWN ROAD TO ITS JUNCTION WITH NATIONAL ROAD N2 AT SWARTKLIP JUNCTION. THEN VIA NATIONAL ROAD N2 AS FAR AS BORCHARDS QUARRY ROAD. THEN ALONG BORCHARDS QUARRY ROAD, NY108, OWEN DRIVE, MILLERS STREET, ZWELITSHA DRIVE, SITHANDATU AVENUE, TERMINUS STREET, NY78, NY1, NY109 TO TERMINUS AT HEIDEVELD STATION. RETURN JOURNEY VIA THE SAME ROUTE . ROUTE D - MFULENI - FAURE - FROM MFULENI VIA UNNAMED ROAD THEN ALONG OLD CAPE TOWN - STRAND ROAD AS FAR AS FAURE. RETURN VIA THE SAME ROUTE. KHAYELITSHA - SOMERSET WEST FROM KHAYELITSHA BUS TERMINUS VIA KHAYELITSHA, LINK ROAD TO SITE C (SITE

No. 35418 483

SERVICE CAMP), THROUGH SITE C TO SWARTKLIP ROAD, RIGHT ONTO KUILS RIVER FREEWAY, ONTO N2 TOWARDS SOMERSET WEST, LEFT R44, RIGHT MAIN ROAD, RIGHT CHURCH STREET TO SOMERSET WEST BUS TERMINUS. RETURN OVER THE REVERSE OF THE ABOUT ROUTE. ATLANTIS ****** A) ATLANTIS - SAXONSEA (INTERNAL) FROM C/O STARKE AND C. UYS VIA C UYS, KERRIA STREET, GARDENIA STREET, OVER CHAREL UYS STREET INTO GARDENIA STREET, GROSVENORE, PALMER, MEERMIN, REYGERSDAL, CHAREL UYS, SAMPSON RIGHT AROUND WESFLEUR, ANNA LANE VIA GROSVENOR TO SAXONSEA TERMINUS AND RETURN. B) ATLANTIS - CNR HEIN AND KLIPFONTEIN ROAD, CAPE TOWN METROPOLITAN AREA ** DEPART SAXONSEA TERMINUS, GROSVENOR, ANNA LANE, BRUTUS, CHAREL UYS, REYGERSDAL, MEERMIN, PALMER AVENUE, GROSVENOR INTO GARDENIA, KERRIA, CHAREL UYS, DASSENBERG DRIVE, WESTCOAST ROAD, BLAAUWBERG (VIA TABLE VIEW SHOPPING CENTRE), KOEBERG ROAD, (VIA KILLARNEY TERMINUS), MONTAGUE DRIVE, BOSMANDAM ROAD, N7, VANGUARD DRIVE, KLIPFONTEIN ROAD, HEINS ROAD, LANSDOWNE ROAD, OTTERY ROAD, LONEDOWN ROAD, STONELANDS ROADS, SURREN ROAD, HANOVER PARK TERMINUS AND RETURN. C) ATLANTIS (WESFLEUR) - MAMRE AND RETURN FROM A.D.E. VIA WILLIAM GOURLAY, CHARLES PIERS, NIEL HARE ROAD, JOHN VAN NIEKERK STREET, CHAREL UYS DRIVE, CHRISTOPHER STARKE, CHAREL UYS DRIVE, OLD MAMRE/DARLING ROAD, MAMRE MAIN ROAD, AROUND TRAFFIC CIRCLE, ENON ROAD, PARADISE ROAD, SILVERSTREAM ROAD, TO CNR. OLD MAMRE/DARLING ROAD AND RETURN. D) ATLANTIS (WESFLEUR) - MALMESBURY AND RETURN FROM A.D.E. VIA WILLIAM GOURLAY, CHARLES PIERS, NIEL HARE ROAD, JOHN VAN NIEKERK STREET, CHAREL UYS, JOHAN VAN NIEKERK STREET, CHRISTOPHER STARKE, CHAREL UYS, MELKBOS STREET (ATLANTIS INDUSTRIA), KLEIN DASSENBERG DRIVE, N7TOWARDS KALBASKRAAL ROAD, ONTO KALBASKRAAL ROAD, N7, ABBOTSDALE ROAD, DISIA STREET, ACACIA STREET, JAKARANDA STREET, ACRELAAN, FRAISIA STREET, GARDENTA STREET, HIVICUS STREET, LEEUBEKKIE STREET, HANEKOM STREET, GARDENIA STREET, IRIS STREET, JAKARANDA STREET, ZAMIA STRAAT, MALMESBURY TERMINUS AND RETURN. TO AND FROM MITCHELLS PLAIN A) MITCHELLS PLAIN - NYANGA STATION FROM THE TERMINUS IN MITCHELLS PLAIN (TOWN CENTRE), EISLEBEN ROAD OR WELTEVREDEN ROAD, LANSDOWNE ROAD, DUINEFONTEIN ROAD, NYANGA STATION AND RETURN. B) MITCHELLS PLAIN - MANNENBERG TERMINUS

MITCHELLS PLAIN TERMINUS (TOWN CENTRE), EISLEBEN ROAD OR WELTEVREDEN ROAD, LANSDOWNE ROAD, VYGEKRAAL STREET, MANENBERG TERMINUS AND RETURN. C) MITCHELLS PLAIN - BLUE WATERS HOLIDAY RESORT ***** FROM TERMINUS IN MITCHELLS PLAIN (TOWN CENTRE), VIA SWARTKLIP ROAD TO THE MUNICIPAL OFFICE IN BLUE WATERS HOLIDAY RESORT AND RETURN. D) MITCHELLS PLAIN - SWARTKLIP INDUSTRIA FROM TERMINUS IN MITCHELLS PLAIN (TOWN CENTRE) VIA MORGENSTER TO THE TERMINUS AT SWARTKLIP INDUSTRIA AREA AND RETURN. E) MITCHELLS PLAIN - CROSSROADS ***** FROM TERMINUS IN MITCHELLS PLAIN (TOWN CENTRE) VIA EISLEBEN ROAD TO TERMINUS IN CROSSROADS AND RETURN. F) MITCHELLS PLAIN TERMINUS - MITCHELLS PLAIN RAILWAY STATION BETWEEN TERMINUS IN MITCHELLS PLAIN (TOWN CENTRE) AND THE RAILWAY STATION IN MITCHELLS PLAIN AND RETURN. G) MITCHELLS PLAIN INTERNAL ROUTE LENTEGEUR STATION BUS TERMINUS, LAVENDER ROAD, MERRYDALE ROAD, SNAPDRAGON ROAD, EISLEBEN ROAD, EROS WAY, MITCHELL AVENUE, MORGENSTER ROAD, WESTGATE MALL, MORGENSTER ROAD, DAGBREEK STREET, PARK ROAD, THE CEDARS, WELTEVREDEN, SPINE ROAD, CARAVELLE ROAD, MERRYDALE ROAD, SPINE ROAD, KATDORING STREET 6TH AVENUE 7TH AVENUE, TOWN CENTRE TERMINUS AND RETURN. H) STRANDFONTEIN - BUCK ROAD TERMINUS FROM STRANDFONTEIN (SUBURB OF MITCHELLS PLAIN) VIA STRANDFONTEIN ROAD, FIFTH AVENUE TO BUCK ROAD TERMINUS AND RETURN. I) STRANDFONTEIN - HANOVER PARK TERMINUS FROM STRANDFONTEIN (SUBURB OF MITCHELLS PLAIN) VIA STRANDFONTEIN ROAD, WETTON CIRCLE, LANSDOWNE ROAD TO HANOVER PARK TERMINUS AND RETURN TO STRANDFONTEIN. J) STRANDFONTEIN - MUIZENBERG ***** FROM STRANDFONTEIN (SUBURB OF MITCHELLS PLAIN) VIA BADEN POWELL DRIVE, ROYAL ROAD, BEACH ROAD TO ATLANTIC ROAD TERMINUS, MUIZENBERG AND RETURN VIA THE SAME ROUTE. K) MITCHELLS PLAIN - ATHLONE INDUSTRIA FROM MITCHELLS PLAIN (TOWN CENTRE) VIA WELTEVREDEN ROAD, LANSDOWNE ROAD, VANGUARD DRIVE, NEW TURFHALL ROAD, DAVID STREET, NOLL STREET, ANGELA STREET AND CLAUDE STREET TO ATHLONE INDUSTRIA AND RETURN VIA THE SAME ROUTE. THE FOLLOWING CONDITIONS ARE IMPOSED ON THIS OPERATING LICENCE IN RESPECT OF SCHEDULED BUS SERVICES. THE OPERATING LICENCE IS ISSUED FOR A PERIOD OF FIVE YEARS OR UNTIL THE CURRENT INTERIM CONTRACT IS REPLACED BY A NEGOTIATED CONTRACT (ENTERED INTO BETWEEN THE CITY OF CAPE TOWN AND THE GOLDEN ARROW BUS SERVICES) AS CONTEMPLATED IN SECTION 41 OF THE NATIONAL LAND TRANSPORT ACT (ACT 5 OF 2009), WHICHEVER OCCURS FIRST. WHERE THE INTERIM CONTRACT BETWEEN THE PROVINCIAL GOVERNMENT AND THE OPERATING LICENCE HOLDER (INCLUDING ALL ADDENDUMS TO THIS CONTRACT) IS

No. 35418 485

TERMINATED, THE OPERATING LICENCE WILL BE CANCELLED SUMMARILY. WHERE THE INTERIM CONTRACT IS AMENDED SO AS TO CHANGE THE AUTHORITY CONVEYED BY THE OPERATING LICENCE, OR TO EXTEND THE DURATION OF THE CONTRACT, THE PROVINCIAL REGULATORY ENTITY MUST AMEND THE OPERATING LICENCE ACCORDINGLY. THE SERVICE TO WHICH THE OPERATING LICENCE RELATES MUST BE PROVIDED IN ACCORDANCE WITH THE VEHICLE OPERATOR AGREEMENT ENTERED INTO BETWEEN THE PROVINCIAL GOVERNMENT AND THE OPERATING LICENCE HOLDER. CHARTER SERVICE ********* 1.FROM POINTS WITHIN A RADIUS OF 20 KM FROM THE OPERATOR'S PLACE OF BUSINESS AT CHRISTOPHER STARK ROAD, ATLANTIS TO PLACES SITUATED WITHIN AN AREA WITH A RADIUS OF 240 KILOMETRES AND RETURN. 2.FROM POINTS WITHIN A RADIUS OF 67 KM FROM THE OPERATOR'S PLACE OF BUSINESS AT 103 BOFORS CIRCLE, EPPING INDUSTRIA TO PLACES SITUATED WITHIN AN AREA WITH A RADIUS OF 240 KILOMETRES AND RETURN. 3. FROM POINTS WITHIN THE MAGISTERIAL DISTRICTS OF BELLVILLE, CAPE TOWN, SIMONSTOWN, WYNBERG, GOODWOOD, KUILS RIVER AND BRACKENFELL TO PLACES SITUATED WITHIN AN AREA WITH A RADIUS OF 240 KILOMETRES AND RETURN 4. FROM POINTS WITHIN A RADIUS OF 20KM FROM MAMRE TO PLACES SITUATED WITHIN AN AREA WITH A RADIUS OF 240 KILOMETRES AND RETURN. CONVEYANCE BY TENDER OR CONTRACT: CONVEYANCE UNDERTAKEN AS AND WHEN REQUIRED - THE CONVEYANCE BY CONTRACT OR AGREEMENT WITH ANY INDUSTRIAL OR COMMERCIAL CONCERN ON THE FOLLOWING ROUTES: (A) WITHIN THE MAGISTERIAL DISTRICT OF THE CAPE, BELLVILLE, WYNBERG, GOODWOOD, KUILS RIVER AND SIMONSTOWN OF THE EMPLOYEES IN THE EMPLOY OF SUCH CONCERN BETWEEN RESIDENTIAL AREA AND PLACE OF EMPLOYMENT WITHIN THE MAGISTERIAL DISTRICTS OF THE CAPE, BELLVILLE, WYNBERG, GOODWOOD, KUILS RIVER AND SIMONSTOWN ALONG ANY EXISTING BUS ROUTE OPERATED BY THE HOLDER OR ALONG ANY COMBINATION OF SUCH ROUTES WITH A DEVIATION FROM OR TO POINTS SITUATED ON EXISTING BUS ROUTES TO OR FROM POINTS SITUATED WITHIN A RADTUS OF 3 KM FROM SUCH ROUTES AND RETURN. TIMETABLE: AS AND WHEN REQUIRED. SCALE OF CHARGES: AS CONTRACTED (B) PERSONS ATTENDING SOCIAL FUNCTIONS OR OTHER PLACES OF AMUSEMENT OR SIGHTSEEING TOURS TO PLACES OF INTEREST OR ATTENDING PICNICS AND SPORTS. FROM ANY PLACE SITUATED NOT MORE THAN 2KM FROM ANY OTHER PLACE SITUATED NOT MORE THAN 2 KM FROM AN EXISTING AUTHORISED ROUTE OF THE HOLDER. (C) PERSONS ATTENDING HOSPITALS OR CLINICS FOR THE PURPOSE OF RECEIVING MEDICAL TREATMENT OR UNDERGOING MEDICAL EXAMINATIONS FROM ANY PLACE SITUATED NOT MORE THAN 2 KM FROM ANY EXISTING AUTHORISED ROUTE OR THE HOLDER TO HOSPITALS OR CLINICS SITUATED NOT MORE THAN 2KM FROM AN EXISTING AUTHORISED ROUTE OF THE HOLDER AND RETURN. GENERIC CONDITIONS IMPOSED ON THIS OPERATING LICENCE IN TERMS OF SECTION 57(5) OF THE NLTA 5/2009: A).THAT THE SERVICE AUTHORIZED BY THE OPERATING LICENCE IS PROVIDED WITH

А

VEHICLE THAT IS AT ALL TIMES COMPLIANT WITH THE CONDITIONS OF THE NATIONAL ROAD TRAFFIC ACT (93 OF 1996) AND THE NATIONAL LAND TRANSPORT ACT (ACT 5 OF 2009). B).THAT THE SERVICE AUTHORIZED BY THE OPERATING LICENCES IS AT ALL TIMES PROVIDED IN A MANNER THAT IS SAFE FOR PASSENGERS AND THAT PASSENGERS ARE AТ ALL TIMES TREATED WITH RESPECT AND DIGNITY. C).THAT THE OPERATING LICENCE ONLY BE USED IN RESPECT OF THE VEHICLE SPECIFIED THEREIN. D).THE OPERATOR MUST ENSURE THAT THE DRIVER OF THE VEHICLE SPECIFIED IN THE OPERATING LICENCE IS PROPERLY LICENCED AND HOLD THE REQUIRED PROFESSIONAL DRIVING PERMIT (PRDP). E). THAT THE OPERATOR AND HIS OR HER AUTHORISED EMPLOYEES ALWAYS MAINTAIN GOOD RELATIONS WITH THE GOVERNMENT DEPARTMENTS. F). THE OPERATOR OR HIS OR HER AUTHORISED EMPLOYEES MAY NOT THREATEN OR INTIMIDATE ANY PERSON OR FELLOW OPERATORS. G).WHERE THE OPERATOR OR HIS OR HER AUTHORISED EMPLOYEES IS INVOLVED IN VIOLENT CONFRONTATIONS, THE OPERATING LICENCE WILL BE SUMMARILY CANCELLED USING THE PROVISIONS OF SECTION 79 OF THE NLTA. H). THE OPERATOR AND HIS OR HER AUTHORISED EMPLOYEES MAY NOT DISRUPT ANY GOVERNMENT MEETINGS. I). THE VEHICLE SPECIFIED IN THIS OPERATING LICENCE IS REGISTERED IN THE NAME OF THE OPERATING LICENCE HOLDER J).A DUPLICATE ORIGINAL OPERATING LICENCE MARKED "FOR THE FILE" HAS BEEN ISSUED FOR THE SAME VEHICLE. THE SERIAL NUMBER OF THIS FACE VALUE DOCUMENT IS 3440602. THIS DUPLICATE DOCUMENT MUST BE KEPT IN A SAFE PLACE BY THE OPERATOR (NOT IN THE VEHICLE) AND CANNOT BE USED TO PROVIDE ANY FORM OF PUBLIC TRANSPORT SERVICE. K.WHERE THE ORIGINAL OPERATING LICENCE "MARKED FOR THE VEHICLE" IS LOST OR DAMAGED, THE HOLDER MUST IMMEDIATELY APPLY FOR A DUPLICATE OPERATING LICENCE. THE DUPLICATE ORIGINAL OPERATING LICENCE MARKED "FOR THE FILE" MAY HOWEVER BE USED BY THE OPERATOR DURING COURT CASES TO SHOW THAT THE VEHICLE IS LINKED TO A VALID OPERATING LICENCE. L).WHERE THE DUPLICATE ORIGINAL OPERATING LICENCE MARKED "FOR THE FILE" TS USED TO PROVIDE A PUBLIC TRANSPORT SERVICE WITH A VEHICLE NOT SPECIFIED THEREIN (DIFFERENT REGISTRATION, CHASSIS OR ENGINE NUMBER), THE OPERATING LICENCE WILL BE SUMMARILY WITHDRAWN USING THE PROVISIONS OF SECTION 79 OF THE NATIONAL LAND TRANSPORT ACT (ACT NO.5 OF 2009). IN SUCH CASES, THE OPERATOR WILL HAVE TO SURRENDER BOTH ORIGINAL OPERATING LICENCES AS WELL AS DISTINGUISHING MARKS RELATING TO THE SERVICE. OP.8246971. (2) G.A.B.S. (PTY) LTD ID NO 920123407. (3) DISTRICT: GANYESA. POSTAL ADDRESS: P.O. BOX 1795, CAPE TOWN, 8000. (4) NEW APPLICATION. (5) 1 X 91 PASSENGERS. (6) THE CONVEYANCE OF PERSONS ON A PARTICULAR BUS ROUTE. (7) AUTHORITY: BUS ROUTES: ****** PASSENGERS AND THEIR PERSONAL EFFECTS, LUGGAGE AND PARCELS WITHIN THE MAGISTERIAL DISTRICTS OF THE CAPE, WYNBERG, BELLVILLE, SIMONSTOWN, GOODWOOD AND KUILSRIVER AND PASSENGERS AND THEIR PERSONAL EFFECTS, LUGGAGE AND

PARCELS OVER THE FOLLOWING ROUTES CITY - BLOUBERG - MELKBOSSTRAND - FROM RIEBEECK STREET, ADDERLEY STREET, HEERENGRACHT, HERTZOG BOULEVARD, PIROW STREET, NATIONAL ROAD, MARINE DRIVE, PAARDEN ISLAND ROAD, CARLISLE STREET, NEPTUNE STREET, SERVICE ROAD, SECTION STREET, KOEBERG ROAD TO KILLARNEY, THEN BLOUBERG MAIN ROAD, OTTO DU PLESSIS DRIVE, SIR DAVID BAIRD DRIVE, BLOUBERG, THEN ALONG SIR BAIRD DRIVE, OTTO DU PLESSIS DRIVE, 11TH AVENUE (MELKBOSSTRAND), MOSTERT STREET, TO TERMINUS ΤN 6TH AVENUE: RETURNING VIA 6TH AVENUE, OTTO DU PLESSIS DRIVE, THEN SAME ROUTE AS FAR AS HEERENGRACHT, HANS STRIJDOM AVENUE, LONG STREET TO RIEBEECK STREET. SCOTTSDENE (KRAAIFONTEIN) - HOCROFT FARM - DURBANVILLE FROM SCOTTSDENE (KRAAIFONTEIN) ALONG THE OLD PAARL ROAD LEFT INTO AND ALONG THE FISANTEKRAAL - AGTER PAARL ROAD THEN LEFT INTO AND ALONG THE MALMESBURY - DURBANVILLE ROAD TO A TERMINAL POINT IN DURBANVILLE. RETURN VIA THE SAME ROUTE. BELLVILLE STATION - KRAAIFONTEIN - SCOTTSDENE AND DE NOVO FROM BLANCKENBERG STREET AND/OR CHARL MALAN STREET ALONG RAILWAY STREET. WILSHAMER STREET, CHARL MALAN STREET, DURBAN STREET, VOORTREKKER ROAD, OLD PAARL ROAD, AS FAR AS DE NOVO - RETURNING VIA OLD PAARL ROAD, VOORTREKKER ROAD, DURBAN STREET, RAILWAY STREET, BLANCKENBERG STREET AND WILSHAMMER STREET TO CHARL MALAN STREET. BELLVILLE STATION - BLACKHEATH - LAYMORE FARM FROM BELLVILLE STATION, VIA SOUTH STREET, BLANCKENBERG STREET, WILSHAMMER STREET, CHARL MALAN STREET, VOORTREKKER ROAD, STRAND ROAD, STATION ROAD ТО KUILS RIVER STATION, RETURNING TO STRAND ROAD AND CONTINUING AS FAR AS: A. JUNCTION OF WIMBLEDON ROAD, THEN ALONG WIMBLEDON ROAD TO B.M.C. MOTOR COMPANY WORKS, RETURNING VIA SAME ROUTE TO BELLVILLE STATION. B. LAYMORE FARM, RETURNING VIA SAME ROUTE TO BELLVILLE STATION. EERSTE RIVER - KLEINVLEI ****************** FROM EERSTE RIVER STATION VIA THE STRAND ROAD THEN ALONG KLEINVLEI STREET AND KEEROM STREET TO A POINT AT THE END OF THE EXISTING KEEROM STREET NEAR ITS INTERSECTION WITH PROTEA AVENUE. RETURN VIA THE SAME ROUTE TO EERSTE RIVER STATION. MOWBRAY - CALTEX REFINERY - POTSDAM ************ FROM MOWBRAY VIA DURBAN ROAD, KLIPFONTEIN ROAD, ATHLONE, KLIPFONTEIN ROAD. VANGUARD DRIVE, GUNNERS CIRCLE, VANGUARD DRIVE AND BOUNDARY ROAD AND MALMESBURY NATIONAL ROAD (N7), TO CALTEX (AFRICA) LIMITED REFINERY AND POTSDAM. KILLARNEY - NUCLEAR POWER STATION AT DUINEFONTEIN

FROM THE CAMBRIDGE HOTEL, MILNERTON VIA KOEBERG ROAD TO KILLARNEY THEN VIA BLOUBERG MAIN ROAD, OTTO DU PLESSIS DRIVE, SIR DAVID BAIRD DRIVE, BLOUBERG THEN ALONG SIR DAVID BAIRD DRIVE, OTTO DU PLESSIS DRIVE, 11TH AVENUE (MELKBOSSTRAND) MOSTERT STREET AS FAR AS MELKBOSSTRAND TERMINUS IN 6TH AVENUE THEN ALONG THE DUINEFONTEIN ROAD AS FAR AS THE NUCLEAR POWER STATION AT DUINEFONTEIN. RETURN VIA THE SAME ROUTE. HANOVER PARK - FIRGROVE (DIRECT) ***** FROM FIRGROVE STATION ROAD, INTO VOORTREKKER ROAD PASS FAURE STATION, LEFT INTO THE STELLENBOSCH NATIONAL ROAD, RIGHT INTO OLD STRAND ROAD, LEFT INTO THE KUILS RIVER NATIONAL ROAD, RIGHT INTO THE SWARTKLIP ROAD, OVER THE RAILWAY CROSSING TO CROSSROADS AT PHILIPPI. ALONG LANSDOWNE ROAD INTO HANOVER PARK AVENUE, SURRAN ROAD, STONELANDS ROAD, LONSTON ROAD, TO A TERMINAL POINT IN LANSPORT ROAD, HANOVER PARK TERMINUS. RETURN VIA THE SAME ROUTE. FIRGROVE - HANOVER PARK (VIA COAST ROAD) FROM FIRGROVE STATION VIA OLD STRAND ROAD LEFT INTO AND ALONG STELLENBOSCH ROAD OVER NATIONAL ROAD (N2) BRIDGE INTO THE COASTAL ROAD (BADEN POWELL DRIVE) RIGHT INTO AND ALONG SWARTKLIP ROAD LEFT INTO LANSDOWNE ROAD RIGHT INTO HEIN ROAD LEFT INTO LANSDOWNE ROAD AS FAR AS HANOVER PARK TERMINUS. RETURN VIA THE SAME ROUTE. DASSENBERG - KILLARNEY FROM DASSENBERG - SIDING AND CHATSWORTH ALONG THE LOCAL ROAD TO ITS INTERSECTION WITH CAPE TOWN/MALMESBURY NATIONAL ROAD (N7) ALONG THE NATIONAL ROAD TO ITS INTERSECTION WITHIN THE ROAD LEADING TO POTSDAM. THROUGH POTSDAM TO AN INTERCHANGE POINT AT KILLARNEY. RETURN VIA SAME ROUTE. KILLARNEY - HANOVER PARK ***** FROM KILLARNEY VIA KOEBERG ROAD, PLATTERKLOOF ROAD, MALMESBURY NATIONAL ROAD (N7), VANGUARD DRIVE, HEIN ROAD AND LANSDOWNE ROAD TO HANOVER PARK TERMINUS. RETURN VIA SAME ROUTE. DASSENBERG SIDING - CAPE TOWN VIA NATIONAL ROAD FROM DASSENBERG SIDING VIA CHATSWORTH AND GROENRIVIER ONTO AND ALONG THE NATIONAL ROAD (N7), KOEBERG ROAD, VOORTREKKER ROAD, ALBERT ROAD, RUSSEL STREET, SIR LOWRY ROAD, PIROW STREET OVER PIROW BRIDGE TO TERMINAL POINT ON THE CAPE TOWN GOLDEN ACRE. RETURN VIA THE SAME ROUTE, SUBJECT TO THE CONDITION THAT ON THE FORWARD JOURNEY TO CAPE TOWN NO PASSENGERS BE PICKED UP ALONG THE NATIONAL ROAD (N7) AND ON THE RETURN JOURNEY FROM CAPE TOWN NO PASSENGERS BE SET DOWN ALONG THE NATIONAL ROAD (N7). MALMESBURY ROUTE DESCRIPTION: ****** A) MALMESBURY VIA ABBOTSDALE/KILLARNEY - CAPE TOWN ***** DEPART MALMESBURY TERMINUS IN ZAMIA STREET, LEFT JAKARANDA, LEFT UNKNOWN

STREET, LEFT IRIS, RIGHT GARDENIA, RIGHT HANEKOM, LEFT LEEUBEKKIE, LEFT HIVICUS, RIGHT GARDENIA, LEFT FRAISIA, LEFT ACRELAAN, RIGHT JAKARANDA, RIGHT ACACIA, LEFT DISIA, RIGHT ABBOTSDALE ROAD, LEFT N7, RIGHT POTSDAM, KOEBERG ROAD, (VIA KILLARNEY) KOEBERG ROAD, RIGHT VOORTREKKER ROAD, RIGHT AROUND SALT RIVER TRAFFIC CIRCLE INTO ALBERT ROAD, NEWMARKET ROAD, STRAND STREET EXT., LEFT BUITEKANT STREET TO CAPE TOWN, GOLDEN ACRE. B) CAPE TOWN - MALOMESBURY VIA KILLARNEY/ABBOTSDALE DEPART FROM CAPE GOLDEN ACRE, TO BUITEKANT STREET RIGHT STRAND STREET EXT. NEWMARKET ROAD, ALBERT ROAD, INTO SALT RIVER TRAFFIC CIRCLE ARUND LEFT VOORTREKKER ROAD, LEFT KOEBERG ROAD (VIA KILLARNEY) KOEBERG ROAD, POTSDAM, LEFT N7 RIGHT ABBOTDALE ROAD, LEFT DISIA, RIGHT ACACIA, LEFT JAKARANDA, LEFT ACRELAAN RIGHT FRAISIA RIGHT GARDENIA LEFT HIVICUS, RIGHT LEEUBEKKIE RIGHT HANEKOM LEFT GARDENIA, LEFT IRIS, RIGHT UNKNOWN STREET, RIGHT JAKARANDA, RIGHT ZAMIA STREET, TO MALMESBURY TERM. C) CAPE TOWN - WESBANK (MALMESBURY) VIA KILLARNEY/ABBOTSDALE DEPART FROM CAPE TOWN TO BUITEKANT STREET RIGHT, RIGHT STRAND STREET EXT., NEWMARKET ROAD, ALBERT ROAD, INTO SALT RIVER TRAFFIC CIRCLE AROUND LEFT VOORTREKKER ROAD, LEFT KOEBERG (VIA KILLARNEY) KOEBERG ROAD, POTSDAM, LEFT N7 RIGHT ABBOTSDALE ROAD, LEFT DISIA, RIGHT ACACIA, LEFT JAKARANDA, LEFT ACRELAAN, RIGHT FRAISIA, RIGHT GARDENIA, LEFT HIVICUS, RIGHT LEEUBEKKIE, RIGHT HANEKOM, LEFT GARDENIA, LEFT IRIS, RIGHT UNKNOWN STREET, RIGHT JAKARANDA, RIGHT ZAMIA STREET, IN VIA MALMESBURY TERM VIA IRIS ROAD, ALPHA. RIGHT MYRTLE ROAD, RIGHT THEN WESTBANK PARKING AREA. D) WESBANK (MALMESBURY) - CAPE TOWN VIA ABBOTSDALE/KILLARNEY DEPART FROM WESBANK PARKING AREA, THEN LEFT MYRTLE ROAD, RIGHT ALPHA, IRIS ROAD VIA MALMESBURY TERMINUS IN ZAMIA STREET, LEFT JAKARANDA, LEFT UNKNOWN STREET, LEFT IRIS, RIGHT GARDENIA, RIGHT HANEKOM, LEFT LEEUBEKKIE, LEFT HIVICUS, RIGHT GARDENIA, LEFT FRAISIA, LEFT ACRELAAN, RIGHT JAKARANDA, RIGHT ACACIA, LEFT DISIA, RIGHT ABBOTSDALE ROAD, LEFT N7, RIGHT POTSDAM, KOEBERG ROAD, (VIA KILLLARNEY) KOEBERG ROAD, RIGHT VOORTREKKER ROAD, RIGHT AROUND SALT RIVER TRAFFIC CIRCLE INTO ALBERT ROAD, NEWMARKET ROAD, STRAND STREET EXT., LEFT BUITEKANT STREET TO CAPE TOWN GOLDEN ACRE. E) MALMESBURY - A.D.E. VIA ABBOTSDALE/KALBASKRAAL/ATLANTIS IND DEPART MALMESBURY TERMINUS IN ZAMIA STREET, LEFT JAKARANDA, LEFT UNKNOWN STREET, LEFT IRIS, RIGHT GARDENIA, RIGHT HANEKOM, LEFT LEEUBEKKIE, LEFT HIVICUS, RIGHT GARDENIA, LEFT FRAISIA, LEFT ACRELAAN, RIGHT JAKARANDA, RIGHT ACACIA, LEFT DISIA, RIGHT ABBOTSDALE ROAD, LEFT N7, LEFT INTO KALBASKRAAL ROAD, THEN RETURN VIA KALBASKRAAL ROAD TOWARDS N7, THEN TURN LEFT ONTO N7, RIGHT KLEIN DASSENBERG DRIVE, RIGHT MELKBOS (ATLANTIS IND), LEFT CHRISTOPHER STARKE, THEN ACROSS CHAREL UYS INTO CHRISTOPHER STARKE, LEFT JOHN VAN NIEKERK, THEN OVER CHAREL UYS INTO JOHAN VAN NIEKERK, THEN RIGHT NEIL HARE, RIGHT CHARLES PIERS, RIGHT VIA WILLIAM GOURLAY TO A.D.E. F) A.D.E. MALMESBURY VIA ATLANTIS IND/KALBASKRAAL/ABBOTSDALE DEPART FROM A.D.E. TO GOURLAY WILLIAM VIA LEFT CHARLES PIERS, LEFT NEIL HARE, THEN LEFT JOHN VAN NIEKERK, INTO CHAREL UYS, THEN OVER JOHAN VAN

NIEKERK, CHRISTOPHER STARKE, INTO CHAREL UYS, THEN CHRISTOPHER STARKE, RIGHT (ATLANTIS IND) MELKBOS LEFT KLEIN DASSENBERG DRIVE, LEFT N7 ONTO TURN RIGHT N7 RIGHT TOWARDS KALBASKRAAL ROAD, VIA THEN RETURN RIGHT ABBOTSDALE ROAD, LEFT DISIA, RIGHT ACACIA, LEFT JAKARANDA, LEFT ACRELAAN, RIGHT FRAISIA, RIGHT GARDENIA, LEFT HIVICUS, RIGHT LEEUBEKKIE RIGHT HANEKOM, LEFT GARDENIA, LEFT IRIS, RIGHT UNKNOWN STREET, JAKARANDA, RIGHT ZAMIA STREET, TO MALMESBURY TERM. G) MALMESBURY VIA ABBOTSDALE/KALBASKRAAL/KILLARNEY - CAPE TOWN DEPART MALMESBURY TERMINUS IN ZAMIA STREET, LEFT JAKARANDA, LEFT UNKNOWN STREET, LEFT IRIS, RIGHT GARDENIA, RIGHT HANEKOM, GARDENIA, RIGHT HANEKOM, LEFT LEEUBEKKIE, LEFT HIVICUS, RIGHT GARDENIA, LEFT FRAISIA, LEFT ACRELAAN, RIGHT JAKARANDA, RIGHT ACACIA, LEFT DISIA, RIGHT ABBOTSDALE ROAD, LEFT Ν7. RIGHT POTSDAM, KOEBERG ROAD, (VIA KILLARNEY) KOEBERG ROAD, RIGHT VOORTREKKER ROAD, RIGHT AROUND SALT RIVER TRAFFIC CIRCLE INTO ALBERT ROAD, NEWMARKET ROAD, STRAND STREET EXT., LEFT BUITEKANT STREET TO CAPE TOWN GOLDEN ACRE. H) CAPE TOWN - MALMESBURY VIA KILLARNEY / KALBASKRAAL / ABBOTSDALE DEPART FROM CAPE TOWN GOLDEN ACRE TO BUITEKANT STREET, RIGHT STRAND STREET. EXT NEWMARKET ROAD, ALBERT ROAD, INTO SALT RIVER TRAFFIC CIRCLE AROUND LEFT VOORTREKKER ROAD, LEFT KOEBERG ROAD, (VIA KILLARNEY) KOEBERG ROAD, POTSDAM LEFT N7 RIGHT ABBOTSDALE ROAD, LEFT DISIA LEFT JARKANDA, RIGHT ACRELAAN, RIGHT FRAISIA, RIGHT GARDENIA LEFT HIVICUS, RIGHT LEEUBEKKIE, RIGHT HANEKOM, LEFT GARDENIA, LEFT IRIS RIGHT UNKNOWN STREET, RIGHT JAKARANDA, RIGHT ZAMIA STREET, TO MALMESBURY TERM. I) MALMESBURY - PHILIDELHIA ***** DEPART MALMESBURY TERMINUS VIA MALMESBURY MAIN ROAD, LEFT OLD MAMRE/DARLING ROAD, LEFT PHILAPDELPHIA ROAD TO PHILADELPHIA TERMINUS. J) PHILADELPHIA - MALMESBURY DEPART FROM RIGHT PHILAPDELPHIA ROAD TO PHILADELPHIA TERMINUS, RIGHT OLD MAMRE/DARLING ROAD, MALMESBURY TERMINUS VIA MALMESBURY MAIN ROAD. K) MALMESBURY - DASSENBERG VIA ABBOTSDALE/KALBASKRAAL DEPART MALMESBURY TERMINUS IN ZAMIA STREET, LEFT JAKARANDA, LEFT UNKNOWN STREET, LEFT IRIS, RIGHT GARDENIA, RIGHT HANEKOM, LEFT LEEUBEKKIE, LEFT HIVICUS, RIGHT GARDENIA, LEFT FRAISIA, LEFT ACRELAAN, RIGHT JAKARANDA, RIGHT ACACIA, LEFT DISIA, RIGHT ABBOTSDALE ROAD, RIGHT N7 LEFT DASSENBERG MAIN ROAD TO DASSENBERG TERMINUS L) DASSENBERG - MALMESBURY ***** DEPART FROM DASSENBERG TERM TO DASSEBERG MAIN ROAD, RIGHT DARLING ROAD/OLD MAMRE INTO MALMESBURY ROAD, VIA MALMESBURY. M) MALMESBURY - DASSENBERG *****

DEPART MALMESBURY TERMINUS VIA MALMESBURY ROAD LEFT INTO OLD MAMRE/DARLING ROAD, LEFT DASSENBERG MAIN ROAD TO DASSENBERG TERMINUS. N) CHATSWORTH VIA DASSENBERG - MALMESBURY DEPART CHATSWORTH TERMINUS IN QUEENS ROAD, LEFT HUDSONSEN ROAD, RIGHT 1ST AVENUE, LEFT MALMESBURY ROAD, RIGHT LINKS, RIGHT MOUNTVIEW ROAD, RIGHT 2NDAVENUE, LEFT ABBOT STREET, RIGHT 5TH AVENUE INTO CHATSWORTH MAIN ROAD, LEFT DASSENBERG MAIN ROAD, LEFT N7, VIA MALMESBURY ROAD TO MALMESBURY TERMINUS. O) MALMESBURY - CHATSWORTH VIA DASSENBERG ***** DEPART FROM MALMESBURY TERMINUS TO MALMESBURY ROAD VIA N7 RIGHT DASSENBERG MAIN ROAD, RIGHT CHARTWORTH MAIN ROAD, INTO 5TH AVENUE, LEFT ABBOT STREET. RIGHT 2ND AVENUE LEFT MOUNTVIEW ROAD LEFT LINKS, LEFT MALMESBURY ROAD, RIGHT 1ST AVENUE, LEFT HUDSONSEN ROAD, RIGHT QUEENS ROAD, IN CHATWORTH TERM. P) DARLING - MALMESBURY DEPART DARLING TERMINUS IN 17TH AVENUE, LEFT DURBAN ROAD, LEFT CALEDON, RIGHT CHURCH STREET, LEFT INTO OLD MAMRE/DARLING STREET, LEFT MALMESBURY ROAD TO TERMINUS. O) MALMESBURY - DARLING ****** DEPART FROM TERMINUS TO MALMESBURY RIGHT DARLING/OLD MAMRE INTO RIGHT CHURCH STREET LEFT CALEDON, RIGHT DURBAN ROAD, RIGHT 17TH AVENUE DARLING TERMINUS. MALMESBURY - CAPE TOWN NOT MORE THAN 15 RESIDENTS OF MALMESBURY AND KALBASKRAAL AND RESIDENTS OF MALMESBURY, ABBOTSDALE, KALBASKRAAL AND VAN SCHOORSDRIF - EMPLOYED OR AT SCHOOL IN CAPE TOWN AND VICINITY - BETWEEN WESBANK, MALMESBURY AND THE STATION DECK, CAPE TOWN VIA - THE SAME ROUTE. ABBOTSDALE - CAPE TOWN ***** FROM MALMESBURY ALONG NATIONAL ROAD, AS FAR AS ROAD LEADING TO ABBOTSDALE, THEN THROUGH ABBOTSDALE AND KALBASKRAAL BACK INTO AND ALONG THE NATIONAL ROAD, TYGERVALLEY ROAD, KOEBERG ROAD, THROUGH MILNERTON AND BROOKLYN INTO MAITLAND THEN VIA VOORTREKKER ROAD, ALBERT ROAD, RUSSEL STREET, SIR LOWRY ROAD AND PIROW STREET, TO TERMINAL POINT ON THE CAPE TOWN STATION DECK. RETURNING VIA THE SAME ROUTE AS FAR AS THE TERMINAL POINT IN ABBOTSDALE, THEN BACK ONTO AND ALONG THE OLD CAPE TOWN/MALMESBURY ROAD INTO MALMESBURY. PHILADELPHIA - CAPE TOWN FROM MALMESBURY ALONG THE OLD MALMESBURY/CAPE TOWN ROAD AS FAR AS THE ROAD LEADING INTO ABBOTSDALE - RETURNING TO MALMESBURY VIA THE SAME ROUTE AND THEN VIA NATIONAL ROAD, THROUGH PHILADELPHIA TO VAN SCHOORSDRIFT, THEN VIA STEELWATER AND KALKFONTEIN, BACK ONTO AND ALONG THE NATIONAL ROAD AND KOEBERG ROAD, THROUGH MILNERTON INTO MAITLAND, THEN VIA VOORTREKKER ROAD, ALBERT ROAD, RUSSEL STREET, SIR LOWRY ROAD AND PIROW STREET TO TERMINAL

POINT ON THE CAPE TOWN STATION DECK. RETURNING VIA THE SAME ROUTE AS FAR AS THE TERMINAL POINT IN ABBOTSDALE THEN BACK ONTO AND ALONG THE NATIONAL ROAD INTO MALMESBURY. KALBASKRAAL - CAPE TOWN FROM MALMESBURY ALONG OLD MALMESBURY/CAPE TOWN ROAD INTO ABBOTSDALE THEN RETURNING TO AND ALONG SAME ROAD THROUGH KALBASKRAAL ONTO AND ALONG THE NATIONAL ROAD, TIGERVALLEY ROAD AND KOEBERG ROAD, THROUGH MILNERTON INTO MAITLAND THEN VIA VOORTREKKER ROAD, ALBERT ROAD, RUSSEL STREET, SIR LOWRY ROAD, PIROW STREET TO TERMINAL POINT ON THE CAPE TOWN STATION DECK. RETURNING VIA THE SAME ROUTE. MALMESBURY - CAPE TOWN (NATIONAL ROAD) FROM MALMESBURY ALONG NATIONAL ROAD AND KOEBERG ROAD, THROUGH MILNERTON INTO MAITLAND THEN VIA VOORTREKKER ROAD, ALBERT ROAD, RUSSEL STREET, SIR LOWRY ROAD, PIROW STREET TO TERMINAL POINT ON THE CAPE TOWN STATION DECK. RETURN VIA THE SAME ROUTE. MAMRE - CAPE TOWN (VIA PELLA) -****** FROM MAMRE VIA MAMRE LOCAL ROAD, DARLING ROAD AND MISSION ROAD TO PELLA, BACK ONTO AND ALONG THE DARLING ROAD AND CAPE TOWN/MALMESBURY NATIONAL ROAD, ALONG NATIONAL ROAD AND KOEBERG ROAD THROUGH POTSDAM, KILLARNEY, MILNERTON AND BROOKLYN ONTO VOORTREKKER ROAD, NEWMARKET STREET, RUSSEL STREET, SIR LOWRY ROAD, PIROW STREET, OVER PIROW BRIDGE TO TERMINAL POINT ON CAPE TOWN STATION DECK. RETURN VIA THE SAME ROUTE. MAMRE - CAPE TOWN VIA PELLA, PAARL/CAPE TOWN AND MALMESBURY/CAPE TOWN NATIONAL ROAD: ** FROM MAMRE VIA LOCAL ROAD, DARLING ROAD AND MISSION ROAD INTO PELLA, THEN VIA DARLING ROAD, MALMESBURY/CAPE TOWN NATIONAL ROAD, PAARL/CAPE TOWN NATIONAL ROAD, KOEBERG ROAD, VOORTREKKER ROAD, ALBERT ROAD, NEWMARKET STREET, RUSSEL STREET, SIR LOWRY ROAD, PIROW STREET OVER PIROW BRIDGE TO CAPE TOWN STATION DECK. RETURN VIA THE SAME ROUTE. MAMRE - CAPE TOWN (VIA MELKBOSSTRAND) ***** FROM MAMRE VIA MAMRE LOCAL ROAD AND DARLING ROAD TO ITS INTERSECTION WITH CAPE TOWN/DARLING ROAD, ALONG MELKBOSSTRAND/DARLING ROAD TO MELKBOSSTRAND, THEN ALONG THE COAST ROAD TO BLOUBERGSTRAND, THEN VIA KILLARNEY, MILNERTON AND BROOKLYN ONTO VOORTREKKER ROAD AT MAITLAND, CONTINUING ALONG VOORTREKKER ROAD, ALBERT ROAD, NEWMARKET STREET, RUSSEL STREET, SIR LOWRY ROAD, PIROW STREET OVER PIROW BRIDGE TO TERMINAL POINT ON THE CAPE TOWN STATION DECK. RETURN VIA THE SAME ROUTE. MAMRE - CAPE TOWN (VIA DASSENBERG, CHATSWORTH AND ADDERLEY ROAD) FROM MAMRE VIA SAXONWORLD, CHATSWORTH AND DASSENBERG ONTO NATIONAL ROAD, THEN VIA PHILADELPHIA, ADDERLEY ROAD, DURBANVILLE, BELLVILLE, VOORTREKKER ROAD, ALBERT ROAD, NEWMARKET STREET, RUSSEL STREET, SIR LOWRY ROAD, PIROW STREET OVER PIROW BRIDGE TO TERMINAL POINT ON THE CAPE TOWN STATION DECK. RETURN VIA THE SAME ROUTE. DARLING - MAMRE - CAPE TOWN (VIA PAARDEN EILAND) FROM TERMINAL POINT AT THE ENTRANCE TO THE TOWNSHIP AT DARLING, THROUGH MAMRE ALONG DARLING ROAD TO ITS JUNCTION WITH THE MALMESBURY/CAPE TOWN

No. 35418 493

NATIONAL ROAD, THEN VIA POTSDAM, KILLARNEY, MILNERTON, KOEBERG ROAD, WYATT STREET (PAARDEN EILAND) SECTION STREET, MARINE DRIVE, TABLE BAY BOULEVARD (WOODSTOCK), LOWER CHURCH STREET, NEW MARKET STREET, RUSSEL STREET, SIR LOWRY ROAD, PIROW STREET, PIROW BRIDGE TO TERMINAL POINT ON CAPE TOWN STATION DECK. RETURN VIA THE SAME ROUTE. NYANGA/GUGULETU TO CALTEX REFINERY/POTSDAM *************** FROM NYANGA TERMINUS VIA GUGULETU AND ROADS NY6 AND NY1 TO KLIPFONTEIN ROAD THEN VIA: (A) VANGUARD DRIVE (AND LANGA) AND GUNNERS CIRCLE; AND/OR (B) NYANGA WEST ROAD, BOUNDARY ROAD, VANGUARD DRIVE, MALMESBURY NATIONAL ROAD TO CALTEX (AFRICA) LIMITED REFINERY AND POTSDAM AND RETURN VIA THE SAME ROUTE. MFULENI TO KUILS RIVER STATION VIA BLACKHEATH STATION: ROUTE A:- FROM MFULENI TOWNSHIP VIA UNNAMED ACCESS ROAD. FROM TOWNSHIP, UNNAMED ROAD, UNNAMED ROAD, UNNAMED ROAD, UNNAMED ROAD, UNNAMED ROAD, UNNAMED ROAD, MAIN ROAD, CAMPAGNE STREET, FABRIEK STREET, UNNAMED ROAD, SAMMY ROAD, STATION ROAD. RETURN VIA THE SAME ROUTE. ROUTE B - MFULENI TO KUILS RIVER STATION VIA NOOIENSFONTEIN ROAD - FROM MFULENI TOWNSHIPS VIA UNNAMED ROAD. FROM TOWNSHIPS, UNNAMED ROAD, NOOIENSFONTEIN ROAD, RAILWAY BRIDGE, DE KUILERN STREET, MURRAY STREET, UNNAMED ROAD, SAMMY ROAD, STATION ROAD. RETURN VIA THE SAME ROUTE. ROUTE C: - MFULENI - NYANGA AND GUGULETU - FROM MFULENI VIA UNNAMED ROAD, THEN ALONG OLD STRAND - CAPE TOWN ROAD TO ITS JUNCTION WITH NATIONAL ROAD N2 AT SWARTKLIP JUNCTION. THEN VIA NATIONAL ROAD N2 AS FAR AS BORCHARDS QUARRY ROAD. THEN ALONG BORCHARDS QUARRY ROAD, NY108, OWEN DRIVE, MILLERS STREET, ZWELITSHA DRIVE, SITHANDATU AVENUE, TERMINUS STREET, NY78, NY1, NY109 TO TERMINUS AT HEIDEVELD STATION. RETURN JOURNEY VIA THE SAME ROUTE. ROUTE D - MFULENI - FAURE - FROM MFULENI VIA UNNAMED ROAD THEN ALONG OLD CAPE TOWN - STRAND ROAD AS FAR AS FAURE. RETURN VIA THE SAME ROUTE. KHAYELITSHA - SOMERSET WEST FROM KHAYELITSHA BUS TERMINUS VIA KHAYELITSHA, LINK ROAD TO SITE C (SITE SERVICE CAMP), THROUGH SITE C TO SWARTKLIP ROAD, RIGHT ONTO KUILS RIVER FREEWAY, ONTO N2 TOWARDS SOMERSET WEST, LEFT R44, RIGHT MAIN ROAD, RIGHT CHURCH STREET TO SOMERSET WEST BUS TERMINUS. RETURN OVER THE REVERSE OF THE ABOUT ROUTE. ATLANTIS ****** A) ATLANTIS - SAXONSEA (INTERNAL) ***** FROM C/O STARKE AND C. UYS VIA C UYS, KERRIA STREET, GARDENIA STREET, OVER CHAREL UYS STREET INTO GARDENIA STREET, GROSVENORE, PALMER, MEERMIN, REYGERSDAL, CHAREL UYS, SAMPSON RIGHT AROUND WESFLEUR, ANNA LANE VIA GROSVENOR TO SAXONSEA TERMINUS AND RETURN. B) ATLANTIS - CNR HEIN AND KLIPFONTEIN ROAD, CAPE TOWN METROPOLITAN AREA ** DEPART SAXONSEA TERMINUS, GROSVENOR, ANNA LANE, BRUTUS, CHAREL UYS, REYGERSDAL, MEERMIN, PALMER AVENUE, GROSVENOR INTO GARDENIA, KERRIA, CHAREL

UYS, DASSENBERG DRIVE, WESTCOAST ROAD, BLAAUWBERG (VIA TABLE VIEW SHOPPING CENTRE), KOEBERG ROAD, (VIA KILLARNEY TERMINUS), MONTAGUE DRIVE, BOSMANDAM ROAD, N7, VANGUARD DRIVE, KLIPFONTEIN ROAD, HEINS ROAD, LANSDOWNE ROAD, OTTERY ROAD, LONEDOWN ROAD, STONELANDS ROADS, SURREN ROAD, HANOVER PARK TERMINUS AND RETURN. C) ATLANTIS (WESFLEUR) - MAMRE AND RETURN FROM A.D.E. VIA WILLIAM GOURLAY, CHARLES PIERS, NIEL HARE ROAD, JOHN VAN NIEKERK STREET, CHAREL UYS DRIVE, CHRISTOPHER STARKE, CHAREL UYS DRIVE, OLD MAMRE/DARLING ROAD, MAMRE MAIN ROAD, AROUND TRAFFIC CIRCLE, ENON ROAD, PARADISE ROAD, SILVERSTREAM ROAD, TO CNR. OLD MAMRE/DARLING ROAD AND RETURN. D) ATLANTIS (WESFLEUR) - MALMESBURY AND RETURN FROM A.D.E. VIA WILLIAM GOURLAY, CHARLES PIERS, NIEL HARE ROAD, JOHN VAN NIEKERK STREET, CHAREL UYS, JOHAN VAN NIEKERK STREET, CHRISTOPHER STARKE, CHAREL UYS, MELKBOS STREET (ATLANTIS INDUSTRIA), KLEIN DASSENBERG DRIVE, N7TOWARDS KALBASKRAAL ROAD, ONTO KALBASKRAAL ROAD, N7, ABBOTSDALE ROAD, DISTA STREET, ACACIA STREET, JAKARANDA STREET, ACRELAAN, FRAISIA STREET, GARDENTA STREET, HIVICUS STREET, LEEUBEKKIE STREET, HANEKOM STREET, GARDENIA STREET, IRIS STREET, JAKARANDA STREET, ZAMIA STRAAT, MALMESBURY TERMINUS AND RETURN. TO AND FROM MITCHELLS PLAIN ***** A) MITCHELLS PLAIN - NYANGA STATION FROM THE TERMINUS IN MITCHELLS PLAIN (TOWN CENTRE), EISLEBEN ROAD OR WELTEVREDEN ROAD, LANSDOWNE ROAD, DUINEFONTEIN ROAD, NYANGA STATION AND RETURN. B) MITCHELLS PLAIN - MANNENBERG TERMINUS MITCHELLS PLAIN TERMINUS (TOWN CENTRE), EISLEBEN ROAD OR WELTEVREDEN ROAD. LANSDOWNE ROAD, VYGEKRAAL STREET, MANENBERG TERMINUS AND RETURN. C) MITCHELLS PLAIN - BLUE WATERS HOLIDAY RESORT FROM TERMINUS IN MITCHELLS PLAIN (TOWN CENTRE), VIA SWARTKLIP ROAD TO THE MUNICIPAL OFFICE IN BLUE WATERS HOLIDAY RESORT AND RETURN. D) MITCHELLS PLAIN - SWARTKLIP INDUSTRIA FROM TERMINUS IN MITCHELLS PLAIN (TOWN CENTRE) VIA MORGENSTER TO THE TERMINUS AT SWARTKLIP INDUSTRIA AREA AND RETURN. E) MITCHELLS PLAIN - CROSSROADS FROM TERMINUS IN MITCHELLS PLAIN (TOWN CENTRE) VIA EISLEBEN ROAD TO TERMINUS IN CROSSROADS AND RETURN. F) MITCHELLS PLAIN TERMINUS - MITCHELLS PLAIN RAILWAY STATION BETWEEN TERMINUS IN MITCHELLS PLAIN (TOWN CENTRE) AND THE RAILWAY STATION IN MITCHELLS PLAIN AND RETURN. G) MITCHELLS PLAIN INTERNAL ROUTE

******************************* LENTEGEUR STATION BUS TERMINUS, LAVENDER ROAD, MERRYDALE ROAD, SNAPDRAGON ROAD, EISLEBEN ROAD, EROS WAY, MITCHELL AVENUE, MORGENSTER ROAD, WESTGATE MALL, MORGENSTER ROAD, DAGBREEK STREET, PARK ROAD, THE CEDARS, WELTEVREDEN, SPINE ROAD, CARAVELLE ROAD, MERRYDALE ROAD, SPINE ROAD, KATDORING STREET 6TH AVENUE 7TH AVENUE, TOWN CENTRE TERMINUS AND RETURN. H) STRANDFONTEIN - BUCK ROAD TERMINUS ********************************* FROM STRANDFONTEIN (SUBURB OF MITCHELLS PLAIN) VIA STRANDFONTEIN ROAD, FIFTH AVENUE TO BUCK ROAD TERMINUS AND RETURN. I) STRANDFONTEIN - HANOVER PARK TERMINUS FROM STRANDFONTEIN (SUBURB OF MITCHELLS PLAIN) VIA STRANDFONTEIN ROAD, WETTON CIRCLE, LANSDOWNE ROAD TO HANOVER PARK TERMINUS AND RETURN TO STRANDFONTEIN. J) STRANDFONTEIN - MUIZENBERG ****** FROM STRANDFONTEIN (SUBURB OF MITCHELLS PLAIN) VIA BADEN POWELL DRIVE, ROYAL ROAD, BEACH ROAD TO ATLANTIC ROAD TERMINUS, MUIZENBERG AND RETURN VTA THE SAME ROUTE. K) MITCHELLS PLAIN - ATHLONE INDUSTRIA FROM MITCHELLS PLAIN (TOWN CENTRE) VIA WELTEVREDEN ROAD, LANSDOWNE ROAD, VANGUARD DRIVE, NEW TURFHALL ROAD, DAVID STREET, NOLL STREET, ANGELA STREET AND CLAUDE STREET TO ATHLONE INDUSTRIA AND RETURN VIA THE SAME ROUTE. THE FOLLOWING CONDITIONS ARE IMPOSED ON THIS OPERATING LICENCE IN RESPECT OF SCHEDULED BUS SERVICES. THE OPERATING LICENCE IS ISSUED FOR A PERIOD OF FIVE YEARS OR UNTIL THE CURRENT INTERIM CONTRACT IS REPLACED BY A NEGOTIATED CONTRACT (ENTERED INTO BETWEEN THE CITY OF CAPE TOWN AND THE GOLDEN ARROW BUS SERVICES) AS CONTEMPLATED IN SECTION 41 OF THE NATIONAL LAND TRANSPORT ACT (ACT 5 OF 2009), WHICHEVER OCCURS FIRST. WHERE THE INTERIM CONTRACT BETWEEN THE PROVINCIAL GOVERNMENT AND THE OPERATING LICENCE HOLDER (INCLUDING ALL ADDENDUMS TO THIS CONTRACT) IS TERMINATED, THE OPERATING LICENCE WILL BE CANCELLED SUMMARILY. WHERE THE INTERIM CONTRACT IS AMENDED SO AS TO CHANGE THE AUTHORITY CONVEYED BY THE OPERATING LICENCE, OR TO EXTEND THE DURATION OF THE CONTRACT, THE PROVINCIAL REGULATORY ENTITY MUST AMEND THE OPERATING LICENCE ACCORDINGLY. THE SERVICE TO WHICH THE OPERATING LICENCE RELATES MUST BE PROVIDED IN ACCORDANCE WITH THE VEHICLE OPERATOR AGREEMENT ENTERED INTO BETWEEN THE PROVINCIAL GOVERNMENT AND THE OPERATING LICENCE HOLDER. CHARTER SERVICE * * * * * * * * * * * * 1.FROM POINTS WITHIN A RADIUS OF 20 KM FROM THE OPERATOR'S PLACE OF BUSINESS AT CHRISTOPHER STARK ROAD, ATLANTIS TO PLACES SITUATED WITHIN AN AREA WITH A RADIUS OF 240 KILOMETRES AND RETURN. 2.FROM POINTS WITHIN A RADIUS OF 67 KM FROM THE OPERATOR'S PLACE OF BUSINESS AT 103 BOFORS CIRCLE, EPPING INDUSTRIA TO PLACES SITUATED WITHIN AN AREA WITH A RADIUS OF 240 KILOMETRES AND RETURN. 3.FROM POINTS WITHIN THE MAGISTERIAL DISTRICTS OF BELLVILLE, CAPE TOWN, SIMONSTOWN, WYNBERG, GOODWOOD, KUILS RIVER AND BRACKENFELL TO PLACES SITUATED WITHIN AN AREA WITH A RADIUS OF 240 KILOMETRES AND RETURN

4.FROM POINTS WITHIN A RADIUS OF 20KM FROM MAMRE TO PLACES SITUATED WITHIN AN AREA WITH A RADIUS OF 240 KILOMETRES AND RETURN. CONVEYANCE BY TENDER OR CONTRACT: CONVEYANCE UNDERTAKEN AS AND WHEN REQUIRED - THE CONVEYANCE BY CONTRACT OR AGREEMENT WITH ANY INDUSTRIAL OR COMMERCIAL CONCERN ON THE FOLLOWING ROUTES: WITHIN THE MAGISTERIAL DISTRICT OF THE CAPE, BELLVILLE, WYNBERG, (A) GOODWOOD, KUILS RIVER AND SIMONSTOWN OF THE EMPLOYEES IN THE EMPLOY OF SUCH CONCERN BETWEEN RESIDENTIAL AREA AND PLACE OF EMPLOYMENT WITHIN THE MAGISTERIAL DISTRICTS OF THE CAPE, BELLVILLE, WYNBERG, GOODWOOD, KUILS RIVER AND SIMONSTOWN ALONG ANY EXISTING BUS ROUTE OPERATED BY THE HOLDER OR ALONG ANY COMBINATION OF SUCH ROUTES WITH A DEVIATION FROM OR TO POINTS SITUATED ON EXISTING BUS ROUTES TO OR FROM POINTS SITUATED WITHIN A RADTUS OF 3 KM FROM SUCH ROUTES AND RETURN. TIMETABLE: AS AND WHEN REQUIRED. SCALE OF CHARGES: AS CONTRACTED (B) PERSONS ATTENDING SOCIAL FUNCTIONS OR OTHER PLACES OF AMUSEMENT OR SIGHTSEEING TOURS TO PLACES OF INTEREST OR ATTENDING PICNICS AND SPORTS. FROM ANY PLACE SITUATED NOT MORE THAN 2KM FROM ANY OTHER PLACE SITUATED NOT MORE THAN 2 KM FROM AN EXISTING AUTHORISED ROUTE OF THE HOLDER. (C) PERSONS ATTENDING HOSPITALS OR CLINICS FOR THE PURPOSE OF RECEIVING MEDICAL TREATMENT OR UNDERGOING MEDICAL EXAMINATIONS FROM ANY PLACE SITUATED NOT MORE THAN 2 KM FROM ANY EXISTING AUTHORISED ROUTE OR THE HOLDER TO HOSPITALS OR CLINICS SITUATED NOT MORE THAN 2KM FROM AN EXISTING AUTHORISED ROUTE OF THE HOLDER AND RETURN. GENERIC CONDITIONS IMPOSED ON THIS OPERATING LICENCE IN TERMS OF SECTION 57(5) OF THE NLTA 5/2009: A).THAT THE SERVICE AUTHORIZED BY THE OPERATING LICENCE IS PROVIDED WITH Α VEHICLE THAT IS AT ALL TIMES COMPLIANT WITH THE CONDITIONS OF THE NATIONAL ROAD TRAFFIC ACT (93 OF 1996) AND THE NATIONAL LAND TRANSPORT ACT (ACT 5 OF 2009). B).THAT THE SERVICE AUTHORIZED BY THE OPERATING LICENCES IS AT ALL TIMES PROVIDED IN A MANNER THAT IS SAFE FOR PASSENGERS AND THAT PASSENGERS ARE AΤ ALL TIMES TREATED WITH RESPECT AND DIGNITY. C).THAT THE OPERATING LICENCE ONLY BE USED IN RESPECT OF THE VEHICLE SPECIFIED THEREIN. D).THE OPERATOR MUST ENSURE THAT THE DRIVER OF THE VEHICLE SPECIFIED IN THE OPERATING LICENCE IS PROPERLY LICENCED AND HOLD THE REQUIRED PROFESSIONAL DRIVING PERMIT (PRDP). E).THAT THE OPERATOR AND HIS OR HER AUTHORISED EMPLOYEES ALWAYS MAINTAIN GOOD RELATIONS WITH THE GOVERNMENT DEPARTMENTS. F). THE OPERATOR OR HIS OR HER AUTHORISED EMPLOYEES MAY NOT THREATEN OR INTIMIDATE ANY PERSON OR FELLOW OPERATORS. G).WHERE THE OPERATOR OR HIS OR HER AUTHORISED EMPLOYEES IS INVOLVED IN

VIOLENT CONFRONTATIONS, THE OPERATING LICENCE WILL BE SUMMARILY CANCELLED USING THE PROVISIONS OF SECTION 79 OF THE NLTA. H).THE OPERATOR AND HIS OR HER AUTHORISED EMPLOYEES MAY NOT DISRUPT ANY GOVERNMENT MEETINGS. I). THE VEHICLE SPECIFIED IN THIS OPERATING LICENCE IS REGISTERED IN THE NAME OF THE OPERATING LICENCE HOLDER J).A DUPLICATE ORIGINAL OPERATING LICENCE MARKED "FOR THE FILE" HAS BEEN ISSUED FOR THE SAME VEHICLE. THE SERIAL NUMBER OF THIS FACE VALUE DOCUMENT IS 3440602. THIS DUPLICATE DOCUMENT MUST BE KEPT IN A SAFE PLACE BY THE OPERATOR (NOT IN THE VEHICLE) AND CANNOT BE USED TO PROVIDE ANY FORM OF PUBLIC TRANSPORT SERVICE. K.WHERE THE ORIGINAL OPERATING LICENCE "MARKED FOR THE VEHICLE" IS LOST OR DAMAGED, THE HOLDER MUST IMMEDIATELY APPLY FOR A DUPLICATE OPERATING LICENCE. THE DUPLICATE ORIGINAL OPERATING LICENCE MARKED "FOR THE FILE" MAY HOWEVER BE USED BY THE OPERATOR DURING COURT CASES TO SHOW THAT THE VEHICLE IS LINKED TO A VALID OPERATING LICENCE. L).WHERE THE DUPLICATE ORIGINAL OPERATING LICENCE MARKED "FOR THE FILE" TS USED TO PROVIDE A PUBLIC TRANSPORT SERVICE WITH A VEHICLE NOT SPECIFIED THEREIN (DIFFERENT REGISTRATION, CHASSIS OR ENGINE NUMBER), THE OPERATING LICENCE WILL BE SUMMARILY WITHDRAWN USING THE PROVISIONS OF SECTION 79 OF THE NATIONAL LAND TRANSPORT ACT (ACT NO.5 OF 2009). IN SUCH CASES, THE OPERATOR WILL HAVE TO SURRENDER BOTH ORIGINAL OPERATING LICENCES AS WELL AS DISTINGUISHING MARKS RELATING TO THE SERVICE. OP.8246972. (2) G.A.B.S. (PTY) LTD ID NO 920123407. (3) DISTRICT: GANYESA. POSTAL ADDRESS: P.O. BOX 1795, CAPE TOWN, 8000. (4) NEW APPLICATION. (5) 1 X 91 PASSENGERS. (6) THE CONVEYANCE OF PERSONS ON A PARTICULAR BUS ROUTE. (7) AUTHORITY: BUS ROUTES: ******** PASSENGERS AND THEIR PERSONAL EFFECTS, LUGGAGE AND PARCELS WITHIN THE MAGISTERIAL DISTRICTS OF THE CAPE, WYNBERG, BELLVILLE, SIMONSTOWN, GOODWOOD AND KUILSRIVER AND PASSENGERS AND THEIR PERSONAL EFFECTS, LUGGAGE AND PARCELS OVER THE FOLLOWING ROUTES CITY - BLOUBERG - MELKBOSSTRAND - FROM RIEBEECK STREET, ADDERLEY STREET, HEERENGRACHT, HERTZOG BOULEVARD, PIROW STREET, NATIONAL ROAD, MARINE DRIVE. PAARDEN ISLAND ROAD, CARLISLE STREET, NEPTUNE STREET, SERVICE ROAD, SECTION STREET, KOEBERG ROAD TO KILLARNEY, THEN BLOUBERG MAIN ROAD, OTTO DU PLESSIS DRIVE, SIR DAVID BAIRD DRIVE, BLOUBERG, THEN ALONG SIR BAIRD DRIVE, OTTO DU PLESSIS DRIVE, 11TH AVENUE (MELKBOSSTRAND), MOSTERT STREET, TO TERMINUS ΤN 6TH AVENUE: RETURNING VIA 6TH AVENUE, OTTO DU PLESSIS DRIVE, THEN SAME ROUTE AS FAR AS HEERENGRACHT, HANS STRIJDOM AVENUE, LONG STREET TO RIEBEECK STREET. SCOTTSDENE (KRAAIFONTEIN) - HOCROFT FARM - DURBANVILLE

FROM SCOTTSDENE (KRAAIFONTEIN) ALONG THE OLD PAARL ROAD LEFT INTO AND ALONG THE FISANTEKRAAL - AGTER PAARL ROAD THEN LEFT INTO AND ALONG THE MALMESBURY - DURBANVILLE ROAD TO A TERMINAL POINT IN DURBANVILLE. RETURN VIA THE SAME ROUTE. BELLVILLE STATION - KRAAIFONTEIN - SCOTTSDENE AND DE NOVO FROM BLANCKENBERG STREET AND/OR CHARL MALAN STREET ALONG RAILWAY STREET, WILSHAMER STREET, CHARL MALAN STREET, DURBAN STREET, VOORTREKKER ROAD, OLD PAARL ROAD, AS FAR AS DE NOVO - RETURNING VIA OLD PAARL ROAD, VOORTREKKER ROAD, DURBAN STREET, RAILWAY STREET, BLANCKENBERG STREET AND WILSHAMMER STREET TO CHARL MALAN STREET. BELLVILLE STATION - BLACKHEATH - LAYMORE FARM FROM BELLVILLE STATION, VIA SOUTH STREET, BLANCKENBERG STREET, WILSHAMMER STREET, CHARL MALAN STREET, VOORTREKKER ROAD, STRAND ROAD, STATION ROAD ΤO KUILS RIVER STATION, RETURNING TO STRAND ROAD AND CONTINUING AS FAR AS: A. JUNCTION OF WIMBLEDON ROAD, THEN ALONG WIMBLEDON ROAD TO B.M.C. MOTOR COMPANY WORKS, RETURNING VIA SAME ROUTE TO BELLVILLE STATION. B. LAYMORE FARM, RETURNING VIA SAME ROUTE TO BELLVILLE STATION. EERSTE RIVER - KLEINVLEI FROM EERSTE RIVER STATION VIA THE STRAND ROAD THEN ALONG KLEINVLEI STREET AND KEEROM STREET TO A POINT AT THE END OF THE EXISTING KEEROM STREET NEAR ITS INTERSECTION WITH PROTEA AVENUE. RETURN VIA THE SAME ROUTE TO EERSTE RIVER STATION. MOWBRAY - CALTEX REFINERY - POTSDAM FROM MOWBRAY VIA DURBAN ROAD, KLIPFONTEIN ROAD, ATHLONE, KLIPFONTEIN ROAD, VANGUARD DRIVE, GUNNERS CIRCLE, VANGUARD DRIVE AND BOUNDARY ROAD AND MALMESBURY NATIONAL ROAD (N7), TO CALTEX (AFRICA) LIMITED REFINERY AND POTSDAM. KILLARNEY - NUCLEAR POWER STATION AT DUINEFONTEIN FROM THE CAMBRIDGE HOTEL, MILNERTON VIA KOEBERG ROAD TO KILLARNEY THEN VIA BLOUBERG MAIN ROAD, OTTO DU PLESSIS DRIVE, SIR DAVID BAIRD DRIVE, BLOUBERG THEN ALONG SIR DAVID BAIRD DRIVE, OTTO DU PLESSIS DRIVE, 11TH AVENUE (MELKBOSSTRAND) MOSTERT STREET AS FAR AS MELKBOSSTRAND TERMINUS IN 6TH AVENUE THEN ALONG THE DUINEFONTEIN ROAD AS FAR AS THE NUCLEAR POWER STATION AT DUINEFONTEIN. RETURN VIA THE SAME ROUTE. HANOVER PARK - FIRGROVE (DIRECT) ***** FROM FIRGROVE STATION ROAD, INTO VOORTREKKER ROAD PASS FAURE STATION, LEFT INTO THE STELLENBOSCH NATIONAL ROAD, RIGHT INTO OLD STRAND ROAD, LEFT INTC THE KUILS RIVER NATIONAL ROAD, RIGHT INTO THE SWARTKLIP ROAD, OVER THE RAILWAY CROSSING TO CROSSROADS AT PHILIPPI. ALONG LANSDOWNE ROAD INTO HANOVER PARK AVENUE, SURRAN ROAD, STONELANDS ROAD, LONSTON ROAD, TO A

TERMINAL POINT IN LANSPORT ROAD, HANOVER PARK TERMINUS. RETURN VIA THE SAME ROUTE. FIRGROVE - HANOVER PARK (VIA COAST ROAD) *********************************** FROM FIRGROVE STATION VIA OLD STRAND ROAD LEFT INTO AND ALONG STELLENBOSCH ROAD OVER NATIONAL ROAD (N2) BRIDGE INTO THE COASTAL ROAD (BADEN POWELL DRIVE) RIGHT INTO AND ALONG SWARTKLIP ROAD LEFT INTO LANSDOWNE ROAD RIGHT INTO HEIN ROAD LEFT INTO LANSDOWNE ROAD AS FAR AS HANOVER PARK TERMINUS. RETURN VIA THE SAME ROUTE. DASSENBERG - KILLARNEY FROM DASSENBERG - SIDING AND CHATSWORTH ALONG THE LOCAL ROAD TO ITS INTERSECTION WITH CAPE TOWN/MALMESBURY NATIONAL ROAD (N7) ALONG THE NATIONAL ROAD TO ITS INTERSECTION WITHIN THE ROAD LEADING TO POTSDAM. THROUGH POTSDAM TO AN INTERCHANGE POINT AT KILLARNEY. RETURN VIA SAME ROUTE. KILLARNEY - HANOVER PARK ***** FROM KILLARNEY VIA KOEBERG ROAD, PLATTERKLOOF ROAD, MALMESBURY NATIONAL ROAD (N7), VANGUARD DRIVE, HEIN ROAD AND LANSDOWNE ROAD TO HANOVER PARK TERMINUS. RETURN VIA SAME ROUTE. DASSENBERG SIDING - CAPE TOWN VIA NATIONAL ROAD FROM DASSENBERG SIDING VIA CHATSWORTH AND GROENRIVIER ONTO AND ALONG THE NATIONAL ROAD (N7), KOEBERG ROAD, VOORTREKKER ROAD, ALBERT ROAD, RUSSEL STREET, SIR LOWRY ROAD, PIROW STREET OVER PIROW BRIDGE TO TERMINAL POINT ON THE CAPE TOWN GOLDEN ACRE. RETURN VIA THE SAME ROUTE, SUBJECT TO THE CONDITION THAT ON THE FORWARD JOURNEY TO CAPE TOWN NO PASSENGERS BE PICKED UP ALONG THE NATIONAL ROAD (N7) AND ON THE RETURN JOURNEY FROM CAPE TOWN NO PASSENGERS BE SET DOWN ALONG THE NATIONAL ROAD (N7). MALMESBURY ROUTE DESCRIPTION: ***** A) MALMESBURY VIA ABBOTSDALE/KILLARNEY - CAPE TOWN DEPART MALMESBURY TERMINUS IN ZAMIA STREET, LEFT JAKARANDA, LEFT UNKNOWN STREET, LEFT IRIS, RIGHT GARDENIA, RIGHT HANEKOM, LEFT LEEUBEKKIE, LEFT HIVICUS, RIGHT GARDENIA, LEFT FRAISIA, LEFT ACRELAAN, RIGHT JAKARANDA, RIGHT ACACIA, LEFT DISIA, RIGHT ABBOTSDALE ROAD, LEFT N7, RIGHT POTSDAM, KOEBERG ROAD, (VIA KILLARNEY) KOEBERG ROAD, RIGHT VOORTREKKER ROAD, RIGHT AROUND SALT RIVER TRAFFIC CIRCLE INTO ALBERT ROAD, NEWMARKET ROAD, STRAND STREET EXT., LEFT BUITEKANT STREET TO CAPE TOWN, GOLDEN ACRE. B) CAPE TOWN - MALOMESBURY VIA KILLARNEY/ABBOTSDALE DEPART FROM CAPE GOLDEN ACRE, TO BUITEKANT STREET RIGHT STRAND STREET EXT, NEWMARKET ROAD, ALBERT ROAD, INTO SALT RIVER TRAFFIC CIRCLE ARUND LEFT VOORTREKKER ROAD, LEFT KOEBERG ROAD (VIA KILLARNEY) KOEBERG ROAD, POTSDAM, LEFT N7 RIGHT ABBOTDALE ROAD, LEFT DISIA, RIGHT ACACIA, LEFT JAKARANDA, LEFT ACRELAAN RIGHT FRAISIA RIGHT GARDENIA LEFT HIVICUS, RIGHT LEEUBEKKIE RIGHT HANEKOM LEFT GARDENIA, LEFT IRIS, RIGHT UNKNOWN STREET, RIGHT JAKARANDA, RIGHT ZAMIA STREET, TO MALMESBURY TERM. C) CAPE TOWN - WESBANK (MALMESBURY) VIA KILLARNEY/ABBOTSDALE

DEPART FROM CAPE TOWN TO BUITEKANT STREET RIGHT, RIGHT STRAND STREET EXT., NEWMARKET ROAD, ALBERT ROAD, INTO SALT RIVER TRAFFIC CIRCLE AROUND LEFT VOORTREKKER ROAD, LEFT KOEBERG (VIA KILLARNEY) KOEBERG ROAD, POTSDAM, LEFT N7 RIGHT ABBOTSDALE ROAD, LEFT DISIA, RIGHT ACACIA, LEFT JAKARANDA, LEFT ACRELAAN, RIGHT FRAISIA, RIGHT GARDENIA, LEFT HIVICUS, RIGHT LEEUBEKKIE, RIGHT HANEKOM, LEFT GARDENIA, LEFT IRIS, RIGHT UNKNOWN STREET, RIGHT JAKARANDA, RIGHT ZAMIA STREET, IN VIA MALMESBURY TERM VIA IRIS ROAD, ALPHA, RIGHT MYRTLE ROAD, RIGHT THEN WESTBANK PARKING AREA. D) WESBANK (MALMESBURY) - CAPE TOWN VIA ABBOTSDALE/KILLARNEY DEPART FROM WESBANK PARKING AREA, THEN LEFT MYRTLE ROAD, RIGHT ALPHA, IRIS ROAD VIA MALMESBURY TERMINUS IN ZAMIA STREET, LEFT JAKARANDA, LEFT UNKNOWN STREET, LEFT IRIS, RIGHT GARDENIA, RIGHT HANEKOM, LEFT LEEUBEKKIE, LEFT HIVICUS, RIGHT GARDENIA, LEFT FRAISIA, LEFT ACRELAAN, RIGHT JAKARANDA, RIGHT ACACIA, LEFT DISIA, RIGHT ABBOTSDALE ROAD, LEFT N7, RIGHT POTSDAM, KOEBERG ROAD, (VIA KILLLARNEY) KOEBERG ROAD, RIGHT VOORTREKKER ROAD, RIGHT AROUND SALT RIVER TRAFFIC CIRCLE INTO ALBERT ROAD, NEWMARKET ROAD, STRAND STREET EXT., LEFT BUITEKANT STREET TO CAPE TOWN GOLDEN ACRE. E) MALMESBURY - A.D.E. VIA ABBOTSDALE/KALBASKRAAL/ATLANTIS IND DEPART MALMESBURY TERMINUS IN ZAMIA STREET, LEFT JAKARANDA, LEFT UNKNOWN STREET, LEFT IRIS, RIGHT GARDENIA, RIGHT HANEKOM, LEFT LEEUBEKKIE, LEFT HIVICUS, RIGHT GARDENIA, LEFT FRAISIA, LEFT ACRELAAN, RIGHT JAKARANDA, RIGHT ACACIA, LEFT DISIA, RIGHT ABBOTSDALE ROAD, LEFT N7, LEFT INTO KALBASKRAAL ROAD, THEN RETURN VIA KALBASKRAAL ROAD TOWARDS N7, THEN TURN LEFT ONTO N7, RIGHT KLEIN DASSENBERG DRIVE, RIGHT MELKBOS (ATLANTIS IND), LEFT CHRISTOPHER STARKE, THEN ACROSS CHAREL UYS INTO CHRISTOPHER STARKE, LEFT JOHN VAN NIEKERK, THEN OVER CHAREL UYS INTO JOHAN VAN NIEKERK, THEN RIGHT NEIL HARE, RIGHT CHARLES PIERS, RIGHT VIA WILLIAM GOURLAY TO A.D.E. F) A.D.E. MALMESBURY VIA ATLANTIS IND/KALBASKRAAL/ABBOTSDALE DEPART FROM A.D.E. TO GOURLAY WILLIAM VIA LEFT CHARLES PIERS, LEFT NEIL HARE, THEN LEFT JOHN VAN NIEKERK, INTO CHAREL UYS, THEN OVER JOHAN VAN NIEKERK, CHRISTOPHER STARKE, INTO CHAREL UYS, THEN CHRISTOPHER STARKE, RIGHT (ATLANTIS IND) MELKBOS LEFT KLEIN DASSENBERG DRIVE, LEFT N7 ONTO TURN RIGHT N7 RIGHT TOWARDS KALBASKRAAL ROAD, VIA THEN RETURN RIGHT ABBOTSDALE ROAD, LEFT DISIA, RIGHT ACACIA, LEFT JAKARANDA, LEFT ACRELAAN, RIGHT FRAISIA, RIGHT GARDENIA, LEFT HIVICUS, RIGHT LEEUBEKKIE RIGHT HANEKOM, LEFT GARDENIA, LEFT IRIS, RIGHT UNKNOWN STREET, JAKARANDA, RIGHT ZAMIA STREET, TO MALMESBURY TERM. G) MALMESBURY VIA ABBOTSDALE/KALBASKRAAL/KILLARNEY - CAPE TOWN DEPART MALMESBURY TERMINUS IN ZAMIA STREET, LEFT JAKARANDA, LEFT UNKNOWN STREET, LEFT IRIS, RIGHT GARDENIA, RIGHT HANEKOM, GARDENIA, RIGHT HANEKOM. LEFT LEEUBEKKIE, LEFT HIVICUS, RIGHT GARDENIA, LEFT FRAISIA, LEFT ACRELAAN, RIGHT JAKARANDA, RIGHT ACACIA, LEFT DISIA, RIGHT ABBOTSDALE ROAD, LEFT Ν7, RIGHT POTSDAM, KOEBERG ROAD, (VIA KILLARNEY) KOEBERG ROAD, RIGHT

VOORTREKKER ROAD, RIGHT AROUND SALT RIVER TRAFFIC CIRCLE INTO ALBERT ROAD. NEWMARKET ROAD, STRAND STREET EXT., LEFT BUITEKANT STREET TO CAPE TOWN GOLDEN ACRE. H) CAPE TOWN - MALMESBURY VIA KILLARNEY / KALBASKRAAL / ABBOTSDALE DEPART FROM CAPE TOWN GOLDEN ACRE TO BUITEKANT STREET, RIGHT STRAND STREET, EXT NEWMARKET ROAD, ALBERT ROAD, INTO SALT RIVER TRAFFIC CIRCLE AROUND LEFT VOORTREKKER ROAD, LEFT KOEBERG ROAD, (VIA KILLARNEY) KOEBERG ROAD, POTSDAM LEFT N7 RIGHT ABBOTSDALE ROAD, LEFT DISIA LEFT JARKANDA, RIGHT ACRELAAN, RIGHT FRAISIA, RIGHT GARDENIA LEFT HIVICUS, RIGHT LEEUBEKKIE, RIGHT HANEKOM, LEFT GARDENIA, LEFT IRIS RIGHT UNKNOWN STREET, RIGHT JAKARANDA, RIGHT ZAMIA STREET, TO MALMESBURY TERM. I) MALMESBURY - PHILIDELHIA **** DEPART MALMESBURY TERMINUS VIA MALMESBURY MAIN ROAD, LEFT OLD MAMRE/DARLING ROAD, LEFT PHILAPDELPHIA ROAD TO PHILADELPHIA TERMINUS. J) PHILADELPHIA - MALMESBURY DEPART FROM RIGHT PHILAPDELPHIA ROAD TO PHILADELPHIA TERMINUS, RIGHT OLD MAMRE/DARLING ROAD, MALMESBURY TERMINUS VIA MALMESBURY MAIN ROAD. K) MALMESBURY - DASSENBERG VIA ABBOTSDALE/KALBASKRAAL DEPART MALMESBURY TERMINUS IN ZAMIA STREET, LEFT JAKARANDA, LEFT UNKNOWN STREET, LEFT IRIS, RIGHT GARDENIA, RIGHT HANEKOM, LEFT LEEUBEKKIE, LEFT HIVICUS, RIGHT GARDENIA, LEFT FRAISIA, LEFT ACRELAAN, RIGHT JAKARANDA, RIGHT ACACIA, LEFT DISIA, RIGHT ABBOTSDALE ROAD, RIGHT N7 LEFT DASSENBERG MAIN ROAD TO DASSENBERG TERMINUS L) DASSENBERG - MALMESBURY DEPART FROM DASSENBERG TERM TO DASSEBERG MAIN ROAD, RIGHT DARLING ROAD/OLD MAMRE INTO MALMESBURY ROAD, VIA MALMESBURY. M) MALMESBURY - DASSENBERG ***** DEPART MALMESBURY TERMINUS VIA MALMESBURY ROAD LEFT INTO OLD MAMRE/DARLING ROAD, LEFT DASSENBERG MAIN ROAD TO DASSENBERG TERMINUS. N) CHATSWORTH VIA DASSENBERG - MALMESBURY DEPART CHATSWORTH TERMINUS IN QUEENS ROAD, LEFT HUDSONSEN ROAD, RIGHT 1ST AVENUE, LEFT MALMESBURY ROAD, RIGHT LINKS, RIGHT MOUNTVIEW ROAD, RIGHT 2ND AVENUE, LEFT ABBOT STREET, RIGHT 5TH AVENUE INTO CHATSWORTH MAIN ROAD, LEFT DASSENBERG MAIN ROAD, LEFT N7, VIA MALMESBURY ROAD TO MALMESBURY TERMINUS. O) MALMESBURY - CHATSWORTH VIA DASSENBERG ***************************** DEPART FROM MALMESBURY TERMINUS TO MALMESBURY ROAD VIA N7 RIGHT DASSENBERG MAIN ROAD, RIGHT CHARTWORTH MAIN ROAD, INTO 5TH AVENUE, LEFT ABBOT STREET. RIGHT 2ND AVENUE LEFT MOUNTVIEW ROAD LEFT LINKS, LEFT MALMESBURY ROAD,

RIGHT 1ST AVENUE, LEFT HUDSONSEN ROAD, RIGHT QUEENS ROAD, IN CHATWORTH TERM. P) DARLING - MALMESBURY ***************** DEPART DARLING TERMINUS IN 17TH AVENUE, LEFT DURBAN ROAD, LEFT CALEDON, RIGHT CHURCH STREET, LEFT INTO OLD MAMRE/DARLING STREET, LEFT MALMESBURY ROAD TO TERMINUS. Q) MALMESBURY - DARLING ****** DEPART FROM TERMINUS TO MALMESBURY RIGHT DARLING/OLD MAMRE INTO RIGHT CHURCH STREET LEFT CALEDON, RIGHT DURBAN ROAD, RIGHT 17TH AVENUE DARLING TERMINUS. MALMESBURY - CAPE TOWN ***** NOT MORE THAN 15 RESIDENTS OF MALMESBURY AND KALBASKRAAL AND RESIDENTS OF MALMESBURY, ABBOTSDALE, KALBASKRAAL AND VAN SCHOORSDRIF - EMPLOYED OR AT SCHOOL IN CAPE TOWN AND VICINITY - BETWEEN WESBANK, MALMESBURY AND THE STATION DECK, CAPE TOWN VIA - THE SAME ROUTE. ABBOTSDALE - CAPE TOWN ***** FROM MALMESBURY ALONG NATIONAL ROAD, AS FAR AS ROAD LEADING TO ABBOTSDALE, THEN THROUGH ABBOTSDALE AND KALBASKRAAL BACK INTO AND ALONG THE NATIONAL ROAD, TYGERVALLEY ROAD, KOEBERG ROAD, THROUGH MILNERTON AND BROOKLYN INTO MAITLAND THEN VIA VOORTREKKER ROAD, ALBERT ROAD, RUSSEL STREET, SIR LOWRY ROAD AND PIROW STREET, TO TERMINAL POINT ON THE CAPE TOWN STATION DECK. RETURNING VIA THE SAME ROUTE AS FAR AS THE TERMINAL POINT IN ABBOTSDALE, THEN BACK ONTO AND ALONG THE OLD CAPE TOWN/MALMESBURY ROAD INTO MALMESBURY. PHILADELPHIA - CAPE TOWN ****** FROM MALMESBURY ALONG THE OLD MALMESBURY/CAPE TOWN ROAD AS FAR AS THE ROAD LEADING INTO ABBOTSDALE - RETURNING TO MALMESBURY VIA THE SAME ROUTE AND THEN VIA NATIONAL ROAD, THROUGH PHILADELPHIA TO VAN SCHOORSDRIFT, THEN VTA STEELWATER AND KALKFONTEIN, BACK ONTO AND ALONG THE NATIONAL ROAD AND KOEBERG ROAD, THROUGH MILNERTON INTO MAITLAND, THEN VIA VOORTREKKER ROAD, ALBERT ROAD, RUSSEL STREET, SIR LOWRY ROAD AND PIROW STREET TO TERMINAL POINT ON THE CAPE TOWN STATION DECK. RETURNING VIA THE SAME ROUTE AS FAR AS THE TERMINAL POINT IN ABBOTSDALE THEN BACK ONTO AND ALONG THE NATIONAL ROAD INTO MALMESBURY. KALBASKRAAL - CAPE TOWN ****************** FROM MALMESBURY ALONG OLD MALMESBURY/CAPE TOWN ROAD INTO ABBOTSDALE THEN RETURNING TO AND ALONG SAME ROAD THROUGH KALBASKRAAL ONTO AND ALONG THE NATIONAL ROAD, TIGERVALLEY ROAD AND KOEBERG ROAD, THROUGH MILNERTON INTO MAITLAND THEN VIA VOORTREKKER ROAD, ALBERT ROAD, RUSSEL STREET, SIR LOWRY ROAD, PIROW STREET TO TERMINAL POINT ON THE CAPE TOWN STATION DECK. RETURNING VIA THE SAME ROUTE. MALMESBURY - CAPE TOWN (NATIONAL ROAD) FROM MALMESBURY ALONG NATIONAL ROAD AND KOEBERG ROAD, THROUGH MILNERTON INTO MAITLAND THEN VIA VOORTREKKER ROAD, ALBERT ROAD, RUSSEL STREET, SIR LOWRY ROAD, PIROW STREET TO TERMINAL POINT ON THE CAPE TOWN STATION DECK. RETURN VIA THE SAME ROUTE.

MAMRE - CAPE TOWN (VIA PELLA) -***** FROM MAMRE VIA MAMRE LOCAL ROAD, DARLING ROAD AND MISSION ROAD TO PELLA, BACK ONTO AND ALONG THE DARLING ROAD AND CAPE TOWN/MALMESBURY NATIONAL ROAD, ALONG NATIONAL ROAD AND KOEBERG ROAD THROUGH POTSDAM, KILLARNEY, MILNERTON AND BROOKLYN ONTO VOORTREKKER ROAD, NEWMARKET STREET, RUSSEL STREET, SIR LOWRY ROAD, PIROW STREET, OVER PIROW BRIDGE TO TERMINAL POINT ON CAPE TOWN STATION DECK. RETURN VIA THE SAME ROUTE. MAMRE - CAPE TOWN VIA PELLA, PAARL/CAPE TOWN AND MALMESBURY/CAPE TOWN NATIONAL ROAD: ** FROM MAMRE VIA LOCAL ROAD, DARLING ROAD AND MISSION ROAD INTO PELLA, THEN VIA DARLING ROAD, MALMESBURY/CAPE TOWN NATIONAL ROAD, PAARL/CAPE TOWN NATIONAL ROAD, KOEBERG ROAD, VOORTREKKER ROAD, ALBERT ROAD, NEWMARKET STREET, RUSSEL STREET, SIR LOWRY ROAD, PIROW STREET OVER PIROW BRIDGE TO CAPE TOWN STATION DECK. RETURN VIA THE SAME ROUTE. MAMRE - CAPE TOWN (VIA MELKBOSSTRAND) ******************************** FROM MAMRE VIA MAMRE LOCAL ROAD AND DARLING ROAD TO ITS INTERSECTION WITH CAPE TOWN/DARLING ROAD, ALONG MELKBOSSTRAND/DARLING ROAD TO MELKBOSSTRAND, THEN ALONG THE COAST ROAD TO BLOUBERGSTRAND, THEN VIA KILLARNEY, MILNERTON AND BROOKLYN ONTO VOORTREKKER ROAD AT MAITLAND, CONTINUING ALONG VOORTREKKER ROAD, ALBERT ROAD, NEWMARKET STREET, RUSSEL STREET, SIR LOWRY ROAD, PIROW STREET OVER PIROW BRIDGE TO TERMINAL POINT ON THE CAPE TOWN STATION DECK. RETURN VIA THE SAME ROUTE. MAMRE - CAPE TOWN (VIA DASSENBERG, CHATSWORTH AND ADDERLEY ROAD) FROM MAMRE VIA SAXONWORLD, CHATSWORTH AND DASSENBERG ONTO NATIONAL ROAD, THEN VIA PHILADELPHIA, ADDERLEY ROAD, DURBANVILLE, BELLVILLE, VOORTREKKER ROAD, ALBERT ROAD, NEWMARKET STREET, RUSSEL STREET, SIR LOWRY ROAD, PIROW STREET OVER PIROW BRIDGE TO TERMINAL POINT ON THE CAPE TOWN STATION DECK. RETURN VIA THE SAME ROUTE. DARLING - MAMRE - CAPE TOWN (VIA PAARDEN EILAND) FROM TERMINAL POINT AT THE ENTRANCE TO THE TOWNSHIP AT DARLING, THROUGH MAMRE ALONG DARLING ROAD TO ITS JUNCTION WITH THE MALMESBURY/CAPE TOWN NATIONAL ROAD, THEN VIA POTSDAM, KILLARNEY, MILNERTON, KOEBERG ROAD, WYATT STREET (PAARDEN EILAND) SECTION STREET, MARINE DRIVE, TABLE BAY BOULEVARD (WOODSTOCK), LOWER CHURCH STREET, NEW MARKET STREET, RUSSEL STREET, SIR LOWRY ROAD, PIROW STREET, PIROW BRIDGE TO TERMINAL POINT ON CAPE TOWN STATION DECK. RETURN VIA THE SAME ROUTE. NYANGA/GUGULETU TO CALTEX REFINERY/POTSDAM FROM NYANGA TERMINUS VIA GUGULETU AND ROADS NY6 AND NY1 TO KLIPFONTEIN ROAD THEN VIA: (A) VANGUARD DRIVE (AND LANGA) AND GUNNERS CIRCLE; AND/OR (B) NYANGA WEST ROAD, BOUNDARY ROAD, VANGUARD DRIVE, MALMESBURY NATIONAL ROAD TO CALTEX (AFRICA) LIMITED REFINERY AND POTSDAM AND RETURN VIA THE SAME ROUTE. MFULENI TO KUILS RIVER STATION VIA BLACKHEATH STATION: ROUTE A:- FROM MFULENI TOWNSHIP VIA UNNAMED ACCESS ROAD. FROM TOWNSHIP, UNNAMED ROAD, UNNAMED ROAD, UNNAMED ROAD, UNNAMED ROAD, UNNAMED ROAD, UNNAMED ROAD, MAIN ROAD, CAMPAGNE STREET, FABRIEK STREET, UNNAMED ROAD,

SAMMY ROAD, STATION ROAD. RETURN VIA THE SAME ROUTE. ROUTE B - MFULENI TO KUILS RIVER STATION VIA NOOIENSFONTEIN ROAD - FROM MFULENI TOWNSHIPS VIA UNNAMED ROAD. FROM TOWNSHIPS, UNNAMED ROAD, NOOIENSFONTEIN ROAD, RAILWAY BRIDGE, DE KUILERN STREET, MURRAY STREET, UNNAMED ROAD, SAMMY ROAD, STATION ROAD. RETURN VIA THE SAME ROUTE. ROUTE C: - MFULENI - NYANGA AND GUGULETU - FROM MFULENI VIA UNNAMED ROAD, THEN ALONG OLD STRAND - CAPE TOWN ROAD TO ITS JUNCTION WITH NATIONAL ROAD N2 AT SWARTKLIP JUNCTION. THEN VIA NATIONAL ROAD N2 AS FAR AS BORCHARDS QUARRY ROAD. THEN ALONG BORCHARDS QUARRY ROAD, NY108, OWEN DRIVE, MILLERS STREET, ZWELITSHA DRIVE, SITHANDATU AVENUE, TERMINUS STREET, NY78, NY1, NY109 TO TERMINUS AT HEIDEVELD STATION. RETURN JOURNEY VIA THE SAME ROUTE. ROUTE D - MFULENI - FAURE - FROM MFULENI VIA UNNAMED ROAD THEN ALONG OLD CAPE TOWN - STRAND ROAD AS FAR AS FAURE. RETURN VIA THE SAME ROUTE. KHAYELITSHA - SOMERSET WEST FROM KHAYELITSHA BUS TERMINUS VIA KHAYELITSHA, LINK ROAD TO SITE C (SITE SERVICE CAMP), THROUGH SITE C TO SWARTKLIP ROAD, RIGHT ONTO KUILS RIVER FREEWAY, ONTO N2 TOWARDS SOMERSET WEST, LEFT R44, RIGHT MAIN ROAD, RIGHT CHURCH STREET TO SOMERSET WEST BUS TERMINUS. RETURN OVER THE REVERSE OF THE ABOUT ROUTE. ATLANTIS ****** A) ATLANTIS - SAXONSEA (INTERNAL) FROM C/O STARKE AND C. UYS VIA C UYS, KERRIA STREET, GARDENIA STREET, OVER CHAREL UYS STREET INTO GARDENIA STREET, GROSVENORE, PALMER, MEERMIN, REYGERSDAL, CHAREL UYS, SAMPSON RIGHT AROUND WESFLEUR, ANNA LANE VIA GROSVENOR TO SAXONSEA TERMINUS AND RETURN. B) ATLANTIS - CNR HEIN AND KLIPFONTEIN ROAD, CAPE TOWN METROPOLITAN AREA ** DEPART SAXONSEA TERMINUS, GROSVENOR, ANNA LANE, BRUTUS, CHAREL UYS, REYGERSDAL, MEERMIN, PALMER AVENUE, GROSVENOR INTO GARDENIA, KERRIA, CHAREL UYS, DASSENBERG DRIVE, WESTCOAST ROAD, BLAAUWBERG (VIA TABLE VIEW SHOPPING CENTRE), KOEBERG ROAD, (VIA KILLARNEY TERMINUS), MONTAGUE DRIVE, BOSMANDAM ROAD, N7, VANGUARD DRIVE, KLIPFONTEIN ROAD, HEINS ROAD, LANSDOWNE ROAD, OTTERY ROAD, LONEDOWN ROAD, STONELANDS ROADS, SURREN ROAD, HANOVER PARK TERMINUS AND RETURN. C) ATLANTIS (WESFLEUR) - MAMRE AND RETURN FROM A.D.E. VIA WILLIAM GOURLAY, CHARLES PIERS, NIEL HARE ROAD, JOHN VAN NIEKERK STREET, CHAREL UYS DRIVE, CHRISTOPHER STARKE, CHAREL UYS DRIVE, OLD MAMRE/DARLING ROAD, MAMRE MAIN ROAD, AROUND TRAFFIC CIRCLE, ENON ROAD, PARADISE ROAD, SILVERSTREAM ROAD, TO CNR. OLD MAMRE/DARLING ROAD AND RETURN. D) ATLANTIS (WESFLEUR) - MALMESBURY AND RETURN FROM A.D.E. VIA WILLIAM GOURLAY, CHARLES PIERS, NIEL HARE ROAD, JOHN VAN NIEKERK STREET, CHAREL UYS, JOHAN VAN NIEKERK STREET, CHRISTOPHER STARKE,

CHAREL UYS, MELKBOS STREET (ATLANTIS INDUSTRIA), KLEIN DASSENBERG DRIVE, N7TOWARDS KALBASKRAAL ROAD, ONTO KALBASKRAAL ROAD, N7, ABBOTSDALE ROAD, DISIA STREET, ACACIA STREET, JAKARANDA STREET, ACRELAAN, FRAISIA STREET, GARDENIA STREET, HIVICUS STREET, LEEUBEKKIE STREET, HANEKOM STREET, GARDENIA STREET, IRIS STREET, JAKARANDA STREET, ZAMIA STRAAT, MALMESBURY TERMINUS AND RETURN. TO AND FROM MITCHELLS PLAIN A) MITCHELLS PLAIN - NYANGA STATION FROM THE TERMINUS IN MITCHELLS PLAIN (TOWN CENTRE), EISLEBEN ROAD OR WELTEVREDEN ROAD, LANSDOWNE ROAD, DUINEFONTEIN ROAD, NYANGA STATION AND RETURN. B) MITCHELLS PLAIN - MANNENBERG TERMINUS MITCHELLS PLAIN TERMINUS (TOWN CENTRE), EISLEBEN ROAD OR WELTEVREDEN ROAD, LANSDOWNE ROAD, VYGEKRAAL STREET, MANENBERG TERMINUS AND RETURN. C) MITCHELLS PLAIN - BLUE WATERS HOLIDAY RESORT FROM TERMINUS IN MITCHELLS PLAIN (TOWN CENTRE), VIA SWARTKLIP ROAD TO THE MUNICIPAL OFFICE IN BLUE WATERS HOLIDAY RESORT AND RETURN. D) MITCHELLS PLAIN - SWARTKLIP INDUSTRIA FROM TERMINUS IN MITCHELLS PLAIN (TOWN CENTRE) VIA MORGENSTER TO THE TERMINUS AT SWARTKLIP INDUSTRIA AREA AND RETURN. E) MITCHELLS PLAIN - CROSSROADS FROM TERMINUS IN MITCHELLS PLAIN (TOWN CENTRE) VIA EISLEBEN ROAD TO TERMINUS IN CROSSROADS AND RETURN. F) MITCHELLS PLAIN TERMINUS - MITCHELLS PLAIN RAILWAY STATION BETWEEN TERMINUS IN MITCHELLS PLAIN (TOWN CENTRE) AND THE RAILWAY STATION IN MITCHELLS PLAIN AND RETURN. G) MITCHELLS PLAIN INTERNAL ROUTE LENTEGEUR STATION BUS TERMINUS, LAVENDER ROAD, MERRYDALE ROAD, SNAPDRAGON ROAD, EISLEBEN ROAD, EROS WAY, MITCHELL AVENUE, MORGENSTER ROAD, WESTGATE MALL, MORGENSTER ROAD, DAGBREEK STREET, PARK ROAD, THE CEDARS, WELTEVREDEN, SPINE ROAD, CARAVELLE ROAD, MERRYDALE ROAD, SPINE ROAD, KATDORING STREET 6TH AVENUE 7TH AVENUE, TOWN CENTRE TERMINUS AND RETURN. H) STRANDFONTEIN - BUCK ROAD TERMINUS FROM STRANDFONTEIN (SUBURB OF MITCHELLS PLAIN) VIA STRANDFONTEIN ROAD, FIFTH AVENUE TO BUCK ROAD TERMINUS AND RETURN. I) STRANDFONTEIN - HANOVER PARK TERMINUS FROM STRANDFONTEIN (SUBURB OF MITCHELLS PLAIN) VIA STRANDFONTEIN ROAD, WETTON CIRCLE, LANSDOWNE ROAD TO HANOVER PARK TERMINUS AND RETURN TO STRANDFONTEIN. J) STRANDFONTEIN - MUIZENBERG ************************* FROM STRANDFONTEIN (SUBURB OF MITCHELLS PLAIN) VIA BADEN POWELL DRIVE,

ROYAL ROAD, BEACH ROAD TO ATLANTIC ROAD TERMINUS, MUIZENBERG AND RETURN VIA THE SAME ROUTE. K) MITCHELLS PLAIN - ATHLONE INDUSTRIA FROM MITCHELLS PLAIN (TOWN CENTRE) VIA WELTEVREDEN ROAD, LANSDOWNE ROAD, VANGUARD DRIVE, NEW TURFHALL ROAD, DAVID STREET, NOLL STREET, ANGELA STREET AND CLAUDE STREET TO ATHLONE INDUSTRIA AND RETURN VIA THE SAME ROUTE. THE FOLLOWING CONDITIONS ARE IMPOSED ON THIS OPERATING LICENCE IN RESPECT OF SCHEDULED BUS SERVICES. THE OPERATING LICENCE IS ISSUED FOR A PERIOD OF FIVE YEARS OR UNTIL THE CURRENT INTERIM CONTRACT IS REPLACED BY A NEGOTIATED CONTRACT (ENTERED INTO BETWEEN THE CITY OF CAPE TOWN AND THE GOLDEN ARROW BUS SERVICES) AS CONTEMPLATED IN SECTION 41 OF THE NATIONAL LAND TRANSPORT ACT (ACT 5 OF 2009), WHICHEVER OCCURS FIRST. WHERE THE INTERIM CONTRACT BETWEEN THE PROVINCIAL GOVERNMENT AND THE OPERATING LICENCE HOLDER (INCLUDING ALL ADDENDUMS TO THIS CONTRACT) IS TERMINATED, THE OPERATING LICENCE WILL BE CANCELLED SUMMARILY. WHERE THE INTERIM CONTRACT IS AMENDED SO AS TO CHANGE THE AUTHORITY CONVEYED BY THE OPERATING LICENCE, OR TO EXTEND THE DURATION OF THE CONTRACT, THE PROVINCIAL REGULATORY ENTITY MUST AMEND THE OPERATING LICENCE ACCORDINGLY. THE SERVICE TO WHICH THE OPERATING LICENCE RELATES MUST BE PROVIDED IN ACCORDANCE WITH THE VEHICLE OPERATOR AGREEMENT ENTERED INTO BETWEEN THE PROVINCIAL GOVERNMENT AND THE OPERATING LICENCE HOLDER. CHARTER SERVICE ***** 1.FROM POINTS WITHIN A RADIUS OF 20 KM FROM THE OPERATOR'S PLACE OF BUSINESS AT CHRISTOPHER STARK ROAD, ATLANTIS TO PLACES SITUATED WITHIN AN AREA WITH A RADIUS OF 240 KILOMETRES AND RETURN. 2.FROM POINTS WITHIN A RADIUS OF 67 KM FROM THE OPERATOR'S PLACE OF BUSINESS AT 103 BOFORS CIRCLE, EPPING INDUSTRIA TO PLACES SITUATED WITHIN AN AREA WITH A RADIUS OF 240 KILOMETRES AND RETURN. 3.FROM POINTS WITHIN THE MAGISTERIAL DISTRICTS OF BELLVILLE, CAPE TOWN, SIMONSTOWN, WYNBERG, GOODWOOD, KUILS RIVER AND BRACKENFELL TO PLACES SITUATED WITHIN AN AREA WITH A RADIUS OF 240 KILOMETRES AND RETURN 4. FROM POINTS WITHIN A RADIUS OF 20KM FROM MAMRE TO PLACES SITUATED WITHIN AN AREA WITH A RADIUS OF 240 KILOMETRES AND RETURN. CONVEYANCE BY TENDER OR CONTRACT: CONVEYANCE UNDERTAKEN AS AND WHEN REQUIRED - THE CONVEYANCE BY CONTRACT OR AGREEMENT WITH ANY INDUSTRIAL OR COMMERCIAL CONCERN ON THE FOLLOWING ROUTES: (A) WITHIN THE MAGISTERIAL DISTRICT OF THE CAPE, BELLVILLE, WYNBERG, GOODWOOD, KUILS RIVER AND SIMONSTOWN OF THE EMPLOYEES IN THE EMPLOY OF SUCH CONCERN BETWEEN RESIDENTIAL AREA AND PLACE OF EMPLOYMENT WITHIN THE MAGISTERIAL DISTRICTS OF THE CAPE, BELLVILLE, WYNBERG, GOODWOOD, KUILS RIVER AND SIMONSTOWN ALONG ANY EXISTING BUS ROUTE OPERATED BY THE HOLDER OR ALONG ANY COMBINATION OF SUCH ROUTES WITH A DEVIATION FROM OR TO POINTS SITUATED ON EXISTING BUS ROUTES TO OR FROM POINTS SITUATED WITHIN A RADIUS

OF 3 KM FROM SUCH ROUTES AND RETURN. TIMETABLE: AS AND WHEN REQUIRED. SCALE OF CHARGES: AS CONTRACTED (B) PERSONS ATTENDING SOCIAL FUNCTIONS OR OTHER PLACES OF AMUSEMENT OR SIGHTSEEING TOURS TO PLACES OF INTEREST OR ATTENDING PICNICS AND SPORTS. FROM ANY PLACE SITUATED NOT MORE THAN 2KM FROM ANY OTHER PLACE SITUATED NOT MORE THAN 2 KM FROM AN EXISTING AUTHORISED ROUTE OF THE HOLDER. (C) PERSONS ATTENDING HOSPITALS OR CLINICS FOR THE PURPOSE OF RECEIVING MEDICAL TREATMENT OR UNDERGOING MEDICAL EXAMINATIONS FROM ANY PLACE SITUATED NOT MORE THAN 2 KM FROM ANY EXISTING AUTHORISED ROUTE OR THE HOLDER TO HOSPITALS OR CLINICS SITUATED NOT MORE THAN 2KM FROM AN EXISTING AUTHORISED ROUTE OF THE HOLDER AND RETURN. GENERIC CONDITIONS IMPOSED ON THIS OPERATING LICENCE IN TERMS OF SECTION 57(5) OF THE NLTA 5/2009: A).THAT THE SERVICE AUTHORIZED BY THE OPERATING LICENCE IS PROVIDED WITH Ά VEHICLE THAT IS AT ALL TIMES COMPLIANT WITH THE CONDITIONS OF THE NATIONAL. ROAD TRAFFIC ACT (93 OF 1996) AND THE NATIONAL LAND TRANSPORT ACT (ACT 5 OF 2009). B).THAT THE SERVICE AUTHORIZED BY THE OPERATING LICENCES IS AT ALL TIMES PROVIDED IN A MANNER THAT IS SAFE FOR PASSENGERS AND THAT PASSENGERS ARE AT ALL TIMES TREATED WITH RESPECT AND DIGNITY. C). THAT THE OPERATING LICENCE ONLY BE USED IN RESPECT OF THE VEHICLE SPECIFIED THEREIN. D).THE OPERATOR MUST ENSURE THAT THE DRIVER OF THE VEHICLE SPECIFIED IN THE OPERATING LICENCE IS PROPERLY LICENCED AND HOLD THE REQUIRED PROFESSIONAL DRIVING PERMIT (PRDP). E).THAT THE OPERATOR AND HIS OR HER AUTHORISED EMPLOYEES ALWAYS MAINTAIN GOOD RELATIONS WITH THE GOVERNMENT DEPARTMENTS. F). THE OPERATOR OR HIS OR HER AUTHORISED EMPLOYEES MAY NOT THREATEN OR INTIMIDATE ANY PERSON OR FELLOW OPERATORS. G).WHERE THE OPERATOR OR HIS OR HER AUTHORISED EMPLOYEES IS INVOLVED IN VIOLENT CONFRONTATIONS, THE OPERATING LICENCE WILL BE SUMMARILY CANCELLED USING THE PROVISIONS OF SECTION 79 OF THE NLTA. H).THE OPERATOR AND HIS OR HER AUTHORISED EMPLOYEES MAY NOT DISRUPT ANY GOVERNMENT MEETINGS. I).THE VEHICLE SPECIFIED IN THIS OPERATING LICENCE IS REGISTERED IN THE NAME OF THE OPERATING LICENCE HOLDER J).A DUPLICATE ORIGINAL OPERATING LICENCE MARKED "FOR THE FILE" HAS BEEN ISSUED FOR THE SAME VEHICLE. THE SERIAL NUMBER OF THIS FACE VALUE DOCUMENT IS 3440602. THIS DUPLICATE DOCUMENT MUST BE KEPT IN A SAFE PLACE BY THE OPERATOR (NOT IN THE VEHICLE) AND CANNOT BE USED TO PROVIDE ANY FORM OF PUBLIC TRANSPORT SERVICE. K.WHERE THE ORIGINAL OPERATING LICENCE "MARKED FOR THE VEHICLE" IS LOST OR DAMAGED, THE HOLDER MUST IMMEDIATELY APPLY FOR A DUPLICATE OPERATING LICENCE. THE DUPLICATE ORIGINAL OPERATING LICENCE MARKED "FOR THE FILE" MAY HOWEVER BE USED BY THE OPERATOR DURING COURT CASES TO SHOW THAT THE VEHICLE IS LINKED TO A VALID OPERATING LICENCE.

L).WHERE THE DUPLICATE ORIGINAL OPERATING LICENCE MARKED "FOR THE FILE" IS USED TO PROVIDE A PUBLIC TRANSPORT SERVICE WITH A VEHICLE NOT SPECIFIED THEREIN (DIFFERENT REGISTRATION, CHASSIS OR ENGINE NUMBER), THE OPERATING LICENCE WILL BE SUMMARILY WITHDRAWN USING THE PROVISIONS OF SECTION 79 OF THE NATIONAL LAND TRANSPORT ACT (ACT NO.5 OF 2009). IN SUCH CASES, THE OPERATOR WILL HAVE TO SURRENDER BOTH ORIGINAL OPERATING LICENCES AS WELL AS DISTINGUISHING MARKS RELATING TO THE SERVICE. OP.8246973. (2) G.A.B.S. (PTY) LTD ID NO 920123407. (3) DISTRICT: GANYESA. POSTAL ADDRESS: P.O. BOX 1795, CAPE TOWN, 8000. (4) NEW APPLICATION. (5) 1 X 91 PASSENGERS. (6) THE CONVEYANCE OF PERSONS ON A PARTICULAR BUS ROUTE. (7) AUTHORITY: BUS ROUTES: ******** PASSENGERS AND THEIR PERSONAL EFFECTS, LUGGAGE AND PARCELS WITHIN THE MAGISTERIAL DISTRICTS OF THE CAPE, WYNBERG, BELLVILLE, SIMONSTOWN, GOODWOOD AND KUILSRIVER AND PASSENGERS AND THEIR PERSONAL EFFECTS, LUGGAGE AND PARCELS OVER THE FOLLOWING ROUTES CITY - BLOUBERG - MELKBOSSTRAND - FROM RIEBEECK STREET, ADDERLEY STREET, HEERENGRACHT, HERTZOG BOULEVARD, PIROW STREET, NATIONAL ROAD, MARINE DRIVE. PAARDEN ISLAND ROAD, CARLISLE STREET, NEPTUNE STREET, SERVICE ROAD, SECTION STREET, KOEBERG ROAD TO KILLARNEY, THEN BLOUBERG MAIN ROAD, OTTO DU PLESSIS DRIVE, SIR DAVID BAIRD DRIVE, BLOUBERG, THEN ALONG SIR BAIRD DRIVE, OTTO DU PLESSIS DRIVE, 11TH AVENUE (MELKBOSSTRAND), MOSTERT STREET, TO TERMINUS ΤN 6TH AVENUE: RETURNING VIA 6TH AVENUE, OTTO DU PLESSIS DRIVE, THEN SAME ROUTE AS FAR AS HEERENGRACHT, HANS STRIJDOM AVENUE, LONG STREET TO RIEBEECK STREET. SCOTTSDENE (KRAAIFONTEIN) - HOCROFT FARM - DURBANVILLE FROM SCOTTSDENE (KRAAIFONTEIN) ALONG THE OLD PAARL ROAD LEFT INTO AND ALONG THE FISANTEKRAAL - AGTER PAARL ROAD THEN LEFT INTO AND ALONG THE MALMESBURY - DURBANVILLE ROAD TO A TERMINAL POINT IN DURBANVILLE. RETURN VIA THE SAME ROUTE. BELLVILLE STATION - KRAAIFONTEIN - SCOTTSDENE AND DE NOVO FROM BLANCKENBERG STREET AND/OR CHARL MALAN STREET ALONG RAILWAY STREET, WILSHAMER STREET, CHARL MALAN STREET, DURBAN STREET, VOORTREKKER ROAD, OLD PAARL ROAD, AS FAR AS DE NOVO - RETURNING VIA OLD PAARL ROAD, VOORTREKKER ROAD, DURBAN STREET, RAILWAY STREET, BLANCKENBERG STREET AND WILSHAMMER STREET TO CHARL MALAN STREET. BELLVILLE STATION - BLACKHEATH - LAYMORE FARM ***** FROM BELLVILLE STATION, VIA SOUTH STREET, BLANCKENBERG STREET, WILSHAMMER

STREET, CHARL MALAN STREET, VOORTREKKER ROAD, STRAND ROAD, STATION ROAD ΤO KUILS RIVER STATION, RETURNING TO STRAND ROAD AND CONTINUING AS FAR AS: A. JUNCTION OF WIMBLEDON ROAD, THEN ALONG WIMBLEDON ROAD TO B.M.C. MOTOR COMPANY WORKS, RETURNING VIA SAME ROUTE TO BELLVILLE STATION. B. LAYMORE FARM, RETURNING VIA SAME ROUTE TO BELLVILLE STATION. EERSTE RIVER - KLEINVLEI ******************* FROM EERSTE RIVER STATION VIA THE STRAND ROAD THEN ALONG KLEINVLEI STREET AND KEEROM STREET TO A POINT AT THE END OF THE EXISTING KEEROM STREET NEAR ITS INTERSECTION WITH PROTEA AVENUE. RETURN VIA THE SAME ROUTE TO EERSTE RIVER STATION. MOWBRAY - CALTEX REFINERY - POTSDAM ***** FROM MOWBRAY VIA DURBAN ROAD, KLIPFONTEIN ROAD, ATHLONE, KLIPFONTEIN ROAD. VANGUARD DRIVE, GUNNERS CIRCLE, VANGUARD DRIVE AND BOUNDARY ROAD AND MALMESBURY NATIONAL ROAD (N7), TO CALTEX (AFRICA) LIMITED REFINERY AND POTSDAM. KILLARNEY - NUCLEAR POWER STATION AT DUINEFONTEIN FROM THE CAMBRIDGE HOTEL, MILNERTON VIA KOEBERG ROAD TO KILLARNEY THEN VIA BLOUBERG MAIN ROAD, OTTO DU PLESSIS DRIVE, SIR DAVID BAIRD DRIVE, BLOUBERG THEN ALONG SIR DAVID BAIRD DRIVE, OTTO DU PLESSIS DRIVE, 11TH AVENUE (MELKBOSSTRAND) MOSTERT STREET AS FAR AS MELKBOSSTRAND TERMINUS IN 6TH AVENUE THEN ALONG THE DUINEFONTEIN ROAD AS FAR AS THE NUCLEAR POWER STATION AT DUINEFONTEIN. RETURN VIA THE SAME ROUTE. HANOVER PARK - FIRGROVE (DIRECT) ****************************** FROM FIRGROVE STATION ROAD, INTO VOORTREKKER ROAD PASS FAURE STATION, LEFT INTO THE STELLENBOSCH NATIONAL ROAD, RIGHT INTO OLD STRAND ROAD, LEFT INTO THE KUILS RIVER NATIONAL ROAD, RIGHT INTO THE SWARTKLIP ROAD, OVER THE RAILWAY CROSSING TO CROSSROADS AT PHILIPPI. ALONG LANSDOWNE ROAD INTO HANOVER PARK AVENUE, SURRAN ROAD, STONELANDS ROAD, LONSTON ROAD, TO A TERMINAL POINT IN LANSPORT ROAD, HANOVER PARK TERMINUS. RETURN VIA THE SAME ROUTE. FIRGROVE - HANOVER PARK (VIA COAST ROAD) *********************************** FROM FIRGROVE STATION VIA OLD STRAND ROAD LEFT INTO AND ALONG STELLENBOSCH ROAD OVER NATIONAL ROAD (N2) BRIDGE INTO THE COASTAL ROAD (BADEN POWELL DRIVE) RIGHT INTO AND ALONG SWARTKLIP ROAD LEFT INTO LANSDOWNE ROAD RIGHT INTO HEIN ROAD LEFT INTO LANSDOWNE ROAD AS FAR AS HANOVER PARK TERMINUS. RETURN VIA THE SAME ROUTE. DASSENBERG - KILLARNEY FROM DASSENBERG - SIDING AND CHATSWORTH ALONG THE LOCAL ROAD TO ITS INTERSECTION WITH CAPE TOWN/MALMESBURY NATIONAL ROAD (N7) ALONG THE NATIONAL ROAD TO ITS INTERSECTION WITHIN THE ROAD LEADING TO POTSDAM. THROUGH POTSDAM TO AN INTERCHANGE POINT AT KILLARNEY. RETURN VIA SAME ROUTE.

KILLARNEY - HANOVER PARK

***** FROM KILLARNEY VIA KOEBERG ROAD, PLATTERKLOOF ROAD, MALMESBURY NATIONAL ROAD (N7), VANGUARD DRIVE, HEIN ROAD AND LANSDOWNE ROAD TO HANOVER PARK TERMINUS. RETURN VIA SAME ROUTE. DASSENBERG SIDING - CAPE TOWN VIA NATIONAL ROAD FROM DASSENBERG SIDING VIA CHATSWORTH AND GROENRIVIER ONTO AND ALONG THE NATIONAL ROAD (N7), KOEBERG ROAD, VOORTREKKER ROAD, ALBERT ROAD, RUSSEL STREET, SIR LOWRY ROAD, PIROW STREET OVER PIROW BRIDGE TO TERMINAL POINT ON THE CAPE TOWN GOLDEN ACRE. RETURN VIA THE SAME ROUTE, SUBJECT TO THE CONDITION THAT ON THE FORWARD JOURNEY TO CAPE TOWN NO PASSENGERS BE PICKED UP ALONG THE NATIONAL ROAD (N7) AND ON THE RETURN JOURNEY FROM CAPE TOWN NO PASSENGERS BE SET DOWN ALONG THE NATIONAL ROAD (N7). MALMESBURY ROUTE DESCRIPTION: ************************* A) MALMESBURY VIA ABBOTSDALE/KILLARNEY - CAPE TOWN DEPART MALMESBURY TERMINUS IN ZAMIA STREET, LEFT JAKARANDA, LEFT UNKNOWN STREET, LEFT IRIS, RIGHT GARDENIA, RIGHT HANEKOM, LEFT LEEUBEKKIE, LEFT HIVICUS, RIGHT GARDENIA, LEFT FRAISIA, LEFT ACRELAAN, RIGHT JAKARANDA, RIGHT ACACIA, LEFT DISIA, RIGHT ABBOTSDALE ROAD, LEFT N7, RIGHT POTSDAM, KOEBERG ROAD, (VIA KILLARNEY) KOEBERG ROAD, RIGHT VOORTREKKER ROAD, RIGHT AROUND SALT RIVER TRAFFIC CIRCLE INTO ALBERT ROAD, NEWMARKET ROAD, STRAND STREET EXT., LEFT BUITEKANT STREET TO CAPE TOWN, GOLDEN ACRE. B) CAPE TOWN - MALOMESBURY VIA KILLARNEY/ABBOTSDALE DEPART FROM CAPE GOLDEN ACRE, TO BUITEKANT STREET RIGHT STRAND STREET EXT, NEWMARKET ROAD, ALBERT ROAD, INTO SALT RIVER TRAFFIC CIRCLE ARUND LEFT VOORTREKKER ROAD, LEFT KOEBERG ROAD (VIA KILLARNEY) KOEBERG ROAD, POTSDAM, LEFT N7 RIGHT ABBOTDALE ROAD, LEFT DISIA, RIGHT ACACIA, LEFT JAKARANDA, LEFT ACRELAAN RIGHT FRAISIA RIGHT GARDENIA LEFT HIVICUS, RIGHT LEEUBEKKIE RIGHT HANEKOM LEFT GARDENIA, LEFT IRIS, RIGHT UNKNOWN STREET, RIGHT JAKARANDA, RIGHT ZAMIA STREET, TO MALMESBURY TERM. C) CAPE TOWN - WESBANK (MALMESBURY) VIA KILLARNEY/ABBOTSDALE DEPART FROM CAPE TOWN TO BUITEKANT STREET RIGHT, RIGHT STRAND STREET EXT., NEWMARKET ROAD, ALBERT ROAD, INTO SALT RIVER TRAFFIC CIRCLE AROUND LEFT VOORTREKKER ROAD, LEFT KOEBERG (VIA KILLARNEY) KOEBERG ROAD, POTSDAM, LEFT N7 RIGHT ABBOTSDALE ROAD, LEFT DISIA, RIGHT ACACIA, LEFT JAKARANDA, LEFT ACRELAAN, RIGHT FRAISIA, RIGHT GARDENIA, LEFT HIVICUS, RIGHT LEEUBEKKIE, RIGHT HANEKOM, LEFT GARDENIA, LEFT IRIS, RIGHT UNKNOWN STREET, RIGHT JAKARANDA, RIGHT ZAMIA STREET, IN VIA MALMESBURY TERM VIA IRIS ROAD, ALPHA, RIGHT MYRTLE ROAD, RIGHT THEN WESTBANK PARKING AREA. D) WESBANK (MALMESBURY) - CAPE TOWN VIA ABBOTSDALE/KILLARNEY DEPART FROM WESBANK PARKING AREA, THEN LEFT MYRTLE ROAD, RIGHT ALPHA, TRTS ROAD VIA MALMESBURY TERMINUS IN ZAMIA STREET, LEFT JAKARANDA, LEFT UNKNOWN STREET, LEFT IRIS, RIGHT GARDENIA, RIGHT HANEKOM, LEFT LEEUBEKKIE, LEFT

No. 35418 511

HIVICUS, RIGHT GARDENIA, LEFT FRAISIA, LEFT ACRELAAN, RIGHT JAKARANDA, RIGHT ACACIA, LEFT DISIA, RIGHT ABBOTSDALE ROAD, LEFT N7, RIGHT POTSDAM, KOEBERG ROAD, (VIA KILLLARNEY) KOEBERG ROAD, RIGHT VOORTREKKER ROAD, RIGHT AROUND SALT RIVER TRAFFIC CIRCLE INTO ALBERT ROAD, NEWMARKET ROAD, STRAND STREET EXT., LEFT BUITEKANT STREET TO CAPE TOWN GOLDEN ACRE. E) MALMESBURY - A.D.E. VIA ABBOTSDALE/KALBASKRAAL/ATLANTIS IND DEPART MALMESBURY TERMINUS IN ZAMIA STREET, LEFT JAKARANDA, LEFT UNKNOWN STREET, LEFT IRIS, RIGHT GARDENIA, RIGHT HANEKOM, LEFT LEEUBEKKIE, LEFT HIVICUS, RIGHT GARDENIA, LEFT FRAISIA, LEFT ACRELAAN, RIGHT JAKARANDA, RIGHT ACACIA, LEFT DISIA, RIGHT ABBOTSDALE ROAD, LEFT N7, LEFT INTO KALBASKRAAL ROAD, THEN RETURN VIA KALBASKRAAL ROAD TOWARDS N7, THEN TURN LEFT ONTO N7, RIGHT KLEIN DASSENBERG DRIVE, RIGHT MELKBOS (ATLANTIS IND), LEFT CHRISTOPHER STARKE, THEN ACROSS CHAREL UYS INTO CHRISTOPHER STARKE, LEFT JOHN VAN NIEKERK, THEN OVER CHAREL UYS INTO JOHAN VAN NIEKERK, THEN RIGHT NEIL HARE, RIGHT CHARLES PIERS, RIGHT VIA WILLIAM GOURLAY TO A.D.E. F) A.D.E. MALMESBURY VIA ATLANTIS IND/KALBASKRAAL/ABBOTSDALE DEPART FROM A.D.E. TO GOURLAY WILLIAM VIA LEFT CHARLES PIERS, LEFT NEIL HARE, THEN LEFT JOHN VAN NIEKERK, INTO CHAREL UYS, THEN OVER JOHAN VAN NIEKERK, CHRISTOPHER STARKE, INTO CHAREL UYS, THEN CHRISTOPHER STARKE, RIGHT (ATLANTIS IND) MELKBOS LEFT KLEIN DASSENBERG DRIVE, LEFT N7 ONTO TURN RIGHT N7 RIGHT TOWARDS KALBASKRAAL ROAD, VIA THEN RETURN RIGHT ABBOTSDALE ROAD, LEFT DISIA, RIGHT ACACIA, LEFT JAKARANDA, LEFT ACRELAAN, RIGHT FRAISIA, RIGHT GARDENIA, LEFT HIVICUS, RIGHT LEEUBEKKIE RIGHT HANEKOM, LEFT GARDENIA, LEFT IRIS, RIGHT UNKNOWN STREET, JAKARANDA, RIGHT ZAMIA STREET, TO MALMESBURY TERM. G) MALMESBURY VIA ABBOTSDALE/KALBASKRAAL/KILLARNEY - CAPE TOWN DEPART MALMESBURY TERMINUS IN ZAMIA STREET, LEFT JAKARANDA, LEFT UNKNOWN STREET, LEFT IRIS, RIGHT GARDENIA, RIGHT HANEKOM, GARDENIA, RIGHT HANEKOM, LEFT LEEUBEKKIE, LEFT HIVICUS, RIGHT GARDENIA, LEFT FRAISIA, LEFT ACRELAAN, RIGHT JAKARANDA, RIGHT ACACIA, LEFT DISIA, RIGHT ABBOTSDALE ROAD, LEFT Ν7, RIGHT POTSDAM, KOEBERG ROAD, (VIA KILLARNEY) KOEBERG ROAD, RIGHT VOORTREKKER ROAD, RIGHT AROUND SALT RIVER TRAFFIC CIRCLE INTO ALBERT ROAD, NEWMARKET ROAD, STRAND STREET EXT., LEFT BUITEKANT STREET TO CAPE TOWN GOLDEN ACRE. H) CAPE TOWN - MALMESBURY VIA KILLARNEY / KALBASKRAAL / ABBOTSDALE DEPART FROM CAPE TOWN GOLDEN ACRE TO BUITEKANT STREET, RIGHT STRAND STREET, EXT NEWMARKET ROAD, ALBERT ROAD, INTO SALT RIVER TRAFFIC CIRCLE AROUND LEFT VOORTREKKER ROAD, LEFT KOEBERG ROAD, (VIA KILLARNEY) KOEBERG ROAD, POTSDAM LEFT N7 RIGHT ABBOTSDALE ROAD, LEFT DISIA LEFT JARKANDA, RIGHT ACRELAAN, RIGHT FRAISIA, RIGHT GARDENIA LEFT HIVICUS, RIGHT LEEUBEKKIE, RIGHT HANEKOM, LEFT GARDENIA, LEFT IRIS RIGHT UNKNOWN STREET, RIGHT JAKARANDA, RIGHT ZAMIA STREET, TO MALMESBURY TERM. I) MALMESBURY - PHILIDELHIA *****

DEPART MALMESBURY TERMINUS VIA MALMESBURY MAIN ROAD, LEFT OLD MAMRE/DARLING ROAD, LEFT PHILAPDELPHIA ROAD TO PHILADELPHIA TERMINUS. J) PHILADELPHIA - MALMESBURY DEPART FROM RIGHT PHILAPDELPHIA ROAD TO PHILADELPHIA TERMINUS, RIGHT OLD MAMRE/DARLING ROAD, MALMESBURY TERMINUS VIA MALMESBURY MAIN ROAD. K) MALMESBURY - DASSENBERG VIA ABBOTSDALE/KALBASKRAAL DEPART MALMESBURY TERMINUS IN ZAMIA STREET, LEFT JAKARANDA, LEFT UNKNOWN STREET, LEFT IRIS, RIGHT GARDENIA, RIGHT HANEKOM, LEFT LEEUBEKKIE, LEFT HIVICUS, RIGHT GARDENIA, LEFT FRAISIA, LEFT ACRELAAN, RIGHT JAKARANDA, RIGHT ACACIA, LEFT DISIA, RIGHT ABBOTSDALE ROAD, RIGHT N7 LEFT DASSENBERG MAIN ROAD TO DASSENBERG TERMINUS L) DASSENBERG - MALMESBURY DEPART FROM DASSENBERG TERM TO DASSEBERG MAIN ROAD, RIGHT DARLING ROAD/OLD MAMRE INTO MALMESBURY ROAD, VIA MALMESBURY. M) MALMESBURY - DASSENBERG ***** DEPART MALMESBURY TERMINUS VIA MALMESBURY ROAD LEFT INTO OLD MAMRE/DARLING ROAD, LEFT DASSENBERG MAIN ROAD TO DASSENBERG TERMINUS. N) CHATSWORTH VIA DASSENBERG - MALMESBURY DEPART CHATSWORTH TERMINUS IN QUEENS ROAD, LEFT HUDSONSEN ROAD, RIGHT 1ST AVENUE, LEFT MALMESBURY ROAD, RIGHT LINKS, RIGHT MOUNTVIEW ROAD, RIGHT 2ND AVENUE, LEFT ABBOT STREET, RIGHT 5TH AVENUE INTO CHATSWORTH MAIN ROAD, LEFT DASSENBERG MAIN ROAD, LEFT N7, VIA MALMESBURY ROAD TO MALMESBURY TERMINUS. O) MALMESBURY - CHATSWORTH VIA DASSENBERG DEPART FROM MALMESBURY TERMINUS TO MALMESBURY ROAD VIA N7 RIGHT DASSENBERG MAIN ROAD, RIGHT CHARTWORTH MAIN ROAD, INTO 5TH AVENUE, LEFT ABBOT STREET, RIGHT 2ND AVENUE LEFT MOUNTVIEW ROAD LEFT LINKS, LEFT MALMESBURY ROAD, RIGHT 1ST AVENUE, LEFT HUDSONSEN ROAD, RIGHT QUEENS ROAD, IN CHATWORTH TERM. P) DARLING - MALMESBURY ****** DEPART DARLING TERMINUS IN 17TH AVENUE, LEFT DURBAN ROAD, LEFT CALEDON, RIGHT CHURCH STREET, LEFT INTO OLD MAMRE/DARLING STREET, LEFT MALMESBURY ROAD TO TERMINUS. Q) MALMESBURY - DARLING ***** DEPART FROM TERMINUS TO MALMESBURY RIGHT DARLING/OLD MAMRE INTO RIGHT CHURCH STREET LEFT CALEDON, RIGHT DURBAN ROAD, RIGHT 17TH AVENUE DARLING TERMINUS. MALMESBURY - CAPE TOWN ****** NOT MORE THAN 15 RESIDENTS OF MALMESBURY AND KALBASKRAAL AND RESIDENTS OF MALMESBURY, ABBOTSDALE, KALBASKRAAL AND VAN SCHOORSDRIF - EMPLOYED OR AT SCHOOL IN CAPE TOWN AND VICINITY - BETWEEN WESBANK, MALMESBURY AND THE STATION DECK, CAPE TOWN VIA - THE SAME ROUTE.

ABBOTSDALE - CAPE TOWN ***** FROM MALMESBURY ALONG NATIONAL ROAD, AS FAR AS ROAD LEADING TO ABBOTSDALE, THEN THROUGH ABBOTSDALE AND KALBASKRAAL BACK INTO AND ALONG THE NATIONAL ROAD, TYGERVALLEY ROAD, KOEBERG ROAD, THROUGH MILNERTON AND BROOKLYN INTO MAITLAND THEN VIA VOORTREKKER ROAD, ALBERT ROAD, RUSSEL STREET, SIR LOWRY ROAD AND PIROW STREET, TO TERMINAL POINT ON THE CAPE TOWN STATION DECK. RETURNING VIA THE SAME ROUTE AS FAR AS THE TERMINAL POINT IN ABBOTSDALE, THEN BACK ONTO AND ALONG THE OLD CAPE TOWN/MALMESBURY ROAD INTO MALMESBURY. PHILADELPHIA - CAPE TOWN FROM MALMESBURY ALONG THE OLD MALMESBURY/CAPE TOWN ROAD AS FAR AS THE ROAD LEADING INTO ABBOTSDALE - RETURNING TO MALMESBURY VIA THE SAME ROUTE AND THEN VIA NATIONAL ROAD, THROUGH PHILADELPHIA TO VAN SCHOORSDRIFT, THEN VIA STEELWATER AND KALKFONTEIN, BACK ONTO AND ALONG THE NATIONAL ROAD AND KOEBERG ROAD, THROUGH MILNERTON INTO MAITLAND, THEN VIA VOORTREKKER ROAD, ALBERT ROAD, RUSSEL STREET, SIR LOWRY ROAD AND PIROW STREET TO TERMINAL POINT ON THE CAPE TOWN STATION DECK. RETURNING VIA THE SAME ROUTE AS FAR AS THE TERMINAL POINT IN ABBOTSDALE THEN BACK ONTO AND ALONG THE NATIONAL ROAD INTO MALMESBURY. KALBASKRAAL - CAPE TOWN ***** FROM MALMESBURY ALONG OLD MALMESBURY/CAPE TOWN ROAD INTO ABBOTSDALE THEN RETURNING TO AND ALONG SAME ROAD THROUGH KALBASKRAAL ONTO AND ALONG THE NATIONAL ROAD, TIGERVALLEY ROAD AND KOEBERG ROAD, THROUGH MILNERTON INTO MAITLAND THEN VIA VOORTREKKER ROAD, ALBERT ROAD, RUSSEL STREET, SIR LOWRY ROAD, PIROW STREET TO TERMINAL POINT ON THE CAPE TOWN STATION DECK. RETURNING VIA THE SAME ROUTE. MALMESBURY - CAPE TOWN (NATIONAL ROAD) ********************************** FROM MALMESBURY ALONG NATIONAL ROAD AND KOEBERG ROAD, THROUGH MILNERTON INTO MAITLAND THEN VIA VOORTREKKER ROAD, ALBERT ROAD, RUSSEL STREET, SIR LOWRY ROAD, PIROW STREET TO TERMINAL POINT ON THE CAPE TOWN STATION DECK. RETURN VIA THE SAME ROUTE. MAMRE - CAPE TOWN (VIA PELLA) -FROM MAMRE VIA MAMRE LOCAL ROAD, DARLING ROAD AND MISSION ROAD TO PELLA, BACK ONTO AND ALONG THE DARLING ROAD AND CAPE TOWN/MALMESBURY NATIONAL ROAD, ALONG NATIONAL ROAD AND KOEBERG ROAD THROUGH POTSDAM, KILLARNEY, MILNERTON AND BROOKLYN ONTO VOORTREKKER ROAD, NEWMARKET STREET, RUSSEL STREET, SIR LOWRY ROAD, PIROW STREET, OVER PIROW BRIDGE TO TERMINAL POINT ON CAPE TOWN STATION DECK. RETURN VIA THE SAME ROUTE. MAMRE - CAPE TOWN VIA PELLA, PAARL/CAPE TOWN AND MALMESBURY/CAPE TOWN NATIONAL ROAD: ** FROM MAMRE VIA LOCAL ROAD, DARLING ROAD AND MISSION ROAD INTO PELLA, THEN VIA DARLING ROAD, MALMESBURY/CAPE TOWN NATIONAL ROAD, PAARL/CAPE TOWN NATIONAL ROAD, KOEBERG ROAD, VOORTREKKER ROAD, ALBERT ROAD, NEWMARKET STREET, RUSSEL STREET, SIR LOWRY ROAD, PIROW STREET OVER PIROW BRIDGE TO

CAPE TOWN STATION DECK. RETURN VIA THE SAME ROUTE.

MAMRE - CAPE TOWN (VIA MELKBOSSTRAND)

FROM MAMRE VIA MAMRE LOCAL ROAD AND DARLING ROAD TO ITS INTERSECTION WITH CAPE TOWN/DARLING ROAD, ALONG MELKBOSSTRAND/DARLING ROAD TO MELKBOSSTRAND, THEN ALONG THE COAST ROAD TO BLOUBERGSTRAND, THEN VIA KILLARNEY, MILNERTON AND BROOKLYN ONTO VOORTREKKER ROAD AT MAITLAND, CONTINUING ALONG VOORTREKKER ROAD, ALBERT ROAD, NEWMARKET STREET, RUSSEL STREET, SIR LOWRY ROAD, PIROW STREET OVER PIROW BRIDGE TO TERMINAL POINT ON THE CAPE TOWN STATION DECK. RETURN VIA THE SAME ROUTE. MAMRE - CAPE TOWN (VIA DASSENBERG, CHATSWORTH AND ADDERLEY ROAD) FROM MAMRE VIA SAXONWORLD, CHATSWORTH AND DASSENBERG ONTO NATIONAL ROAD, THEN VIA PHILADELPHIA, ADDERLEY ROAD, DURBANVILLE, BELLVILLE, VOORTREKKER ROAD, ALBERT ROAD, NEWMARKET STREET, RUSSEL STREET, SIR LOWRY ROAD, PIROW STREET OVER PIROW BRIDGE TO TERMINAL POINT ON THE CAPE TOWN STATION DECK. RETURN VIA THE SAME ROUTE. DARLING - MAMRE - CAPE TOWN (VIA PAARDEN EILAND) FROM TERMINAL POINT AT THE ENTRANCE TO THE TOWNSHIP AT DARLING, THROUGH MAMRE ALONG DARLING ROAD TO ITS JUNCTION WITH THE MALMESBURY/CAPE TOWN NATIONAL ROAD, THEN VIA POTSDAM, KILLARNEY, MILNERTON, KOEBERG ROAD, WYATT STREET (PAARDEN EILAND) SECTION STREET, MARINE DRIVE, TABLE BAY BOULEVARD (WOODSTOCK), LOWER CHURCH STREET, NEW MARKET STREET, RUSSEL STREET, SIR LOWRY ROAD, PIROW STREET, PIROW BRIDGE TO TERMINAL POINT ON CAPE TOWN STATION DECK. RETURN VIA THE SAME ROUTE. NYANGA/GUGULETU TO CALTEX REFINERY/POTSDAM FROM NYANGA TERMINUS VIA GUGULETU AND ROADS NY6 AND NY1 TO KLIPFONTEIN ROAD THEN VIA: (A) VANGUARD DRIVE (AND LANGA) AND GUNNERS CIRCLE; AND/OR (B) NYANGA WEST ROAD, BOUNDARY ROAD, VANGUARD DRIVE, MALMESBURY NATIONAL ROAD TO CALTEX (AFRICA) LIMITED REFINERY AND POTSDAM AND RETURN VIA THE SAME ROUTE. MFULENI TO KUILS RIVER STATION VIA BLACKHEATH STATION: ROUTE A:- FROM MFULENI TOWNSHIP VIA UNNAMED ACCESS ROAD. FROM TOWNSHIP, UNNAMED ROAD, UNNAMED ROAD, UNNAMED ROAD, UNNAMED ROAD, UNNAMED ROAD, UNNAMED ROAD, MAIN ROAD, CAMPAGNE STREET, FABRIEK STREET, UNNAMED ROAD, SAMMY ROAD, STATION ROAD. RETURN VIA THE SAME ROUTE. ROUTE B - MFULENI TO KUILS RIVER STATION VIA NOOIENSFONTEIN ROAD - FROM MFULENI TOWNSHIPS VIA UNNAMED ROAD. FROM TOWNSHIPS, UNNAMED ROAD, NOOIENSFONTEIN ROAD, RAILWAY BRIDGE, DE KUILERN STREET, MURRAY STREET, UNNAMED ROAD, SAMMY ROAD, STATION ROAD. RETURN VIA THE SAME ROUTE. ROUTE C: - MFULENI - NYANGA AND GUGULETU - FROM MFULENI VIA UNNAMED ROAD, THEN ALONG OLD STRAND - CAPE TOWN ROAD TO ITS JUNCTION WITH NATIONAL ROAD N2 AT SWARTKLIP JUNCTION. THEN VIA NATIONAL ROAD N2 AS FAR AS BORCHARDS QUARRY ROAD. THEN ALONG BORCHARDS QUARRY ROAD, NY108, OWEN DRIVE, MILLERS STREET, ZWELITSHA DRIVE, SITHANDATU AVENUE, TERMINUS STREET, NY78, NY1, NY109 TO TERMINUS AT HEIDEVELD STATION. RETURN JOURNEY VIA THE SAME ROUTE. ROUTE D - MFULENI - FAURE - FROM MFULENI VIA UNNAMED ROAD THEN ALONG OLD CAPE TOWN - STRAND ROAD AS FAR AS FAURE. RETURN VIA THE SAME ROUTE. KHAYELITSHA - SOMERSET WEST ******************* FROM KHAYELITSHA BUS TERMINUS VIA KHAYELITSHA, LINK ROAD TO SITE C (SITE

SERVICE CAMP), THROUGH SITE C TO SWARTKLIP ROAD, RIGHT ONTO KUILS RIVER FREEWAY, ONTO N2 TOWARDS SOMERSET WEST, LEFT R44, RIGHT MAIN ROAD, RIGHT CHURCH STREET TO SOMERSET WEST BUS TERMINUS. RETURN OVER THE REVERSE OF THE ABOUT ROUTE. ATLANTIS ****** A) ATLANTIS - SAXONSEA (INTERNAL) ****** FROM C/O STARKE AND C. UYS VIA C UYS, KERRIA STREET, GARDENIA STREET, OVER CHAREL UYS STREET INTO GARDENIA STREET, GROSVENORE, PALMER, MEERMIN, REYGERSDAL, CHAREL UYS, SAMPSON RIGHT AROUND WESFLEUR, ANNA LANE VIA GROSVENOR TO SAXONSEA TERMINUS AND RETURN. B) ATLANTIS - CNR HEIN AND KLIPFONTEIN ROAD, CAPE TOWN METROPOLITAN AREA ** DEPART SAXONSEA TERMINUS, GROSVENOR, ANNA LANE, BRUTUS, CHAREL UYS, REYGERSDAL, MEERMIN, PALMER AVENUE, GROSVENOR INTO GARDENIA, KERRIA, CHAREL UYS, DASSENBERG DRIVE, WESTCOAST ROAD, BLAAUWBERG (VIA TABLE VIEW SHOPPING CENTRE), KOEBERG ROAD, (VIA KILLARNEY TERMINUS), MONTAGUE DRIVE, BOSMANDAM ROAD, N7, VANGUARD DRIVE, KLIPFONTEIN ROAD, HEINS ROAD, LANSDOWNE ROAD, OTTERY ROAD, LONEDOWN ROAD, STONELANDS ROADS, SURREN ROAD, HANOVER PARK TERMINUS AND RETURN. C) ATLANTIS (WESFLEUR) - MAMRE AND RETURN FROM A.D.E. VIA WILLIAM GOURLAY, CHARLES PIERS, NIEL HARE ROAD, JOHN VAN NIEKERK STREET, CHAREL UYS DRIVE, CHRISTOPHER STARKE, CHAREL UYS DRIVE, OLD MAMRE/DARLING ROAD, MAMRE MAIN ROAD, AROUND TRAFFIC CIRCLE, ENON ROAD, PARADISE ROAD, SILVERSTREAM ROAD, TO CNR. OLD MAMRE/DARLING ROAD AND RETURN. D) ATLANTIS (WESFLEUR) - MALMESBURY AND RETURN FROM A.D.E. VIA WILLIAM GOURLAY, CHARLES PIERS, NIEL HARE ROAD, JOHN VAN NIEKERK STREET, CHAREL UYS, JOHAN VAN NIEKERK STREET, CHRISTOPHER STARKE, CHAREL UYS, MELKBOS STREET (ATLANTIS INDUSTRIA), KLEIN DASSENBERG DRIVE, N7TOWARDS KALBASKRAAL ROAD, ONTO KALBASKRAAL ROAD, N7, ABBOTSDALE ROAD, DISIA STREET, ACACIA STREET, JAKARANDA STREET, ACRELAAN, FRAISIA STREET, GARDENIA STREET, HIVICUS STREET, LEEUBEKKIE STREET, HANEKOM STREET, GARDENIA STREET, IRIS STREET, JAKARANDA STREET, ZAMIA STRAAT, MALMESBURY TERMINUS AND RETURN. TO AND FROM MITCHELLS PLAIN ***** A) MITCHELLS PLAIN - NYANGA STATION ********* FROM THE TERMINUS IN MITCHELLS PLAIN (TOWN CENTRE), EISLEBEN ROAD OR WELTEVREDEN ROAD, LANSDOWNE ROAD, DUINEFONTEIN ROAD, NYANGA STATION AND RETURN. B) MITCHELLS PLAIN - MANNENBERG TERMINUS *****

MITCHELLS PLAIN TERMINUS (TOWN CENTRE), EISLEBEN ROAD OR WELTEVREDEN ROAD, LANSDOWNE ROAD, VYGEKRAAL STREET, MANENBERG TERMINUS AND RETURN. C) MITCHELLS PLAIN - BLUE WATERS HOLIDAY RESORT FROM TERMINUS IN MITCHELLS PLAIN (TOWN CENTRE), VIA SWARTKLIP ROAD TO THE MUNICIPAL OFFICE IN BLUE WATERS HOLIDAY RESORT AND RETURN. D) MITCHELLS PLAIN - SWARTKLIP INDUSTRIA FROM TERMINUS IN MITCHELLS PLAIN (TOWN CENTRE) VIA MORGENSTER TO THE TERMINUS AT SWARTKLIP INDUSTRIA AREA AND RETURN. E) MITCHELLS PLAIN - CROSSROADS ***** FROM TERMINUS IN MITCHELLS PLAIN (TOWN CENTRE) VIA EISLEBEN ROAD TO TERMINUS IN CROSSROADS AND RETURN. F) MITCHELLS PLAIN TERMINUS - MITCHELLS PLAIN RAILWAY STATION BETWEEN TERMINUS IN MITCHELLS PLAIN (TOWN CENTRE) AND THE RAILWAY STATION IN MITCHELLS PLAIN AND RETURN. G) MITCHELLS PLAIN INTERNAL ROUTE ****************************** LENTEGEUR STATION BUS TERMINUS, LAVENDER ROAD, MERRYDALE ROAD, SNAPDRAGON ROAD, EISLEBEN ROAD, EROS WAY, MITCHELL AVENUE, MORGENSTER ROAD, WESTGATE MALL, MORGENSTER ROAD, DAGBREEK STREET, PARK ROAD, THE CEDARS, WELTEVREDEN, SPINE ROAD, CARAVELLE ROAD, MERRYDALE ROAD, SPINE ROAD, KATDORING STREET 6TH AVENUE 7TH AVENUE, TOWN CENTRE TERMINUS AND RETURN. H) STRANDFONTEIN - BUCK ROAD TERMINUS FROM STRANDFONTEIN (SUBURB OF MITCHELLS PLAIN) VIA STRANDFONTEIN ROAD, FIFTH AVENUE TO BUCK ROAD TERMINUS AND RETURN. I) STRANDFONTEIN - HANOVER PARK TERMINUS FROM STRANDFONTEIN (SUBURB OF MITCHELLS PLAIN) VIA STRANDFONTEIN ROAD, WETTON CIRCLE, LANSDOWNE ROAD TO HANOVER PARK TERMINUS AND RETURN TO STRANDFONTEIN. J) STRANDFONTEIN - MUIZENBERG ******* FROM STRANDFONTEIN (SUBURB OF MITCHELLS PLAIN) VIA BADEN POWELL DRIVE, ROYAL ROAD, BEACH ROAD TO ATLANTIC ROAD TERMINUS, MUIZENBERG AND RETURN VTA THE SAME ROUTE. K) MITCHELLS PLAIN - ATHLONE INDUSTRIA FROM MITCHELLS PLAIN (TOWN CENTRE) VIA WELTEVREDEN ROAD, LANSDOWNE ROAD, VANGUARD DRIVE, NEW TURFHALL ROAD, DAVID STREET, NOLL STREET, ANGELA STREET AND CLAUDE STREET TO ATHLONE INDUSTRIA AND RETURN VIA THE SAME ROUTE. THE FOLLOWING CONDITIONS ARE IMPOSED ON THIS OPERATING LICENCE IN RESPECT OF SCHEDULED BUS SERVICES. THE OPERATING LICENCE IS ISSUED FOR A PERIOD OF FIVE YEARS OR UNTIL THE CURRENT INTERIM CONTRACT IS REPLACED BY A NEGOTIATED CONTRACT (ENTERED INTO BETWEEN THE CITY OF CAPE TOWN AND THE GOLDEN ARROW BUS SERVICES) AS CONTEMPLATED IN SECTION 41 OF THE NATIONAL LAND TRANSPORT ACT (ACT 5 OF 2009), WHICHEVER OCCURS FIRST. WHERE THE INTERIM CONTRACT BETWEEN THE PROVINCIAL GOVERNMENT AND THE OPERATING LICENCE HOLDER (INCLUDING ALL ADDENDUMS TO THIS CONTRACT) IS

No. 35418 517

TERMINATED, THE OPERATING LICENCE WILL BE CANCELLED SUMMARILY. WHERE THE INTERIM CONTRACT IS AMENDED SO AS TO CHANGE THE AUTHORITY CONVEYED BY THE OPERATING LICENCE, OR TO EXTEND THE DURATION OF THE CONTRACT, THE PROVINCIAL REGULATORY ENTITY MUST AMEND THE OPERATING LICENCE ACCORDINGLY. THE SERVICE TO WHICH THE OPERATING LICENCE RELATES MUST BE PROVIDED IN ACCORDANCE WITH THE VEHICLE OPERATOR AGREEMENT ENTERED INTO BETWEEN THE PROVINCIAL GOVERNMENT AND THE OPERATING LICENCE HOLDER. CHARTER SERVICE ********* 1.FROM POINTS WITHIN A RADIUS OF 20 KM FROM THE OPERATOR'S PLACE OF BUSINESS AT CHRISTOPHER STARK ROAD, ATLANTIS TO PLACES SITUATED WITHIN AN AREA WITH A RADIUS OF 240 KILOMETRES AND RETURN. 2.FROM POINTS WITHIN A RADIUS OF 67 KM FROM THE OPERATOR'S PLACE OF BUSINESS AT 103 BOFORS CIRCLE, EPPING INDUSTRIA TO PLACES SITUATED WITHIN AN AREA WITH A RADIUS OF 240 KILOMETRES AND RETURN. 3. FROM POINTS WITHIN THE MAGISTERIAL DISTRICTS OF BELLVILLE, CAPE TOWN, SIMONSTOWN, WYNBERG, GOODWOOD, KUILS RIVER AND BRACKENFELL TO PLACES SITUATED WITHIN AN AREA WITH A RADIUS OF 240 KILOMETRES AND RETURN 4.FROM POINTS WITHIN A RADIUS OF 20KM FROM MAMRE TO PLACES SITUATED WITHIN AN AREA WITH A RADIUS OF 240 KILOMETRES AND RETURN. CONVEYANCE BY TENDER OR CONTRACT: ***** CONVEYANCE UNDERTAKEN AS AND WHEN REOUIRED - THE CONVEYANCE BY CONTRACT OR AGREEMENT WITH ANY INDUSTRIAL OR COMMERCIAL CONCERN ON THE FOLLOWING ROUTES: (A) WITHIN THE MAGISTERIAL DISTRICT OF THE CAPE, BELLVILLE, WYNBERG, GOODWOOD, KUILS RIVER AND SIMONSTOWN OF THE EMPLOYEES IN THE EMPLOY OF SUCH CONCERN BETWEEN RESIDENTIAL AREA AND PLACE OF EMPLOYMENT WITHIN THE MAGISTERIAL DISTRICTS OF THE CAPE, BELLVILLE, WYNBERG, GOODWOOD, KUILS RIVER AND SIMONSTOWN ALONG ANY EXISTING BUS ROUTE OPERATED BY THE HOLDER OR ALONG ANY COMBINATION OF SUCH ROUTES WITH A DEVIATION FROM OR TO POINTS SITUATED ON EXISTING BUS ROUTES TO OR FROM POINTS SITUATED WITHIN A RADIUS OF 3 KM FROM SUCH ROUTES AND RETURN. TIMETABLE: AS AND WHEN REQUIRED. SCALE OF CHARGES: AS CONTRACTED (B) PERSONS ATTENDING SOCIAL FUNCTIONS OR OTHER PLACES OF AMUSEMENT OR SIGHTSEEING TOURS TO PLACES OF INTEREST OR ATTENDING PICNICS AND SPORTS. FROM ANY PLACE SITUATED NOT MORE THAN 2KM FROM ANY OTHER PLACE SITUATED NOT MORE THAN 2 KM FROM AN EXISTING AUTHORISED ROUTE OF THE HOLDER. (C) PERSONS ATTENDING HOSPITALS OR CLINICS FOR THE PURPOSE OF RECEIVING MEDICAL TREATMENT OR UNDERGOING MEDICAL EXAMINATIONS FROM ANY PLACE SITUATED NOT MORE THAN 2 KM FROM ANY EXISTING AUTHORISED ROUTE OR THE HOLDER TO HOSPITALS OR CLINICS SITUATED NOT MORE THAN 2KM FROM AN EXISTING AUTHORISED ROUTE OF THE HOLDER AND RETURN. GENERIC CONDITIONS IMPOSED ON THIS OPERATING LICENCE IN TERMS OF SECTION 57(5) OF THE NLTA 5/2009: A).THAT THE SERVICE AUTHORIZED BY THE OPERATING LICENCE IS PROVIDED WITH

Α

VEHICLE THAT IS AT ALL TIMES COMPLIANT WITH THE CONDITIONS OF THE NATIONAL ROAD TRAFFIC ACT (93 OF 1996) AND THE NATIONAL LAND TRANSPORT ACT (ACT 5 OF 2009). B).THAT THE SERVICE AUTHORIZED BY THE OPERATING LICENCES IS AT ALL TIMES PROVIDED IN A MANNER THAT IS SAFE FOR PASSENGERS AND THAT PASSENGERS ARE AΤ ALL TIMES TREATED WITH RESPECT AND DIGNITY. C).THAT THE OPERATING LICENCE ONLY BE USED IN RESPECT OF THE VEHICLE SPECIFIED THEREIN. D).THE OPERATOR MUST ENSURE THAT THE DRIVER OF THE VEHICLE SPECIFIED IN THE OPERATING LICENCE IS PROPERLY LICENCED AND HOLD THE REQUIRED PROFESSIONAL DRIVING PERMIT (PRDP). E). THAT THE OPERATOR AND HIS OR HER AUTHORISED EMPLOYEES ALWAYS MAINTAIN GOOD RELATIONS WITH THE GOVERNMENT DEPARTMENTS. F).THE OPERATOR OR HIS OR HER AUTHORISED EMPLOYEES MAY NOT THREATEN OR INTIMIDATE ANY PERSON OR FELLOW OPERATORS. G).WHERE THE OPERATOR OR HIS OR HER AUTHORISED EMPLOYEES IS INVOLVED IN VIOLENT CONFRONTATIONS, THE OPERATING LICENCE WILL BE SUMMARILY CANCELLED USING THE PROVISIONS OF SECTION 79 OF THE NLTA. H).THE OPERATOR AND HIS OR HER AUTHORISED EMPLOYEES MAY NOT DISRUPT ANY GOVERNMENT MEETINGS. I).THE VEHICLE SPECIFIED IN THIS OPERATING LICENCE IS REGISTERED IN THE NAME OF THE OPERATING LICENCE HOLDER J).A DUPLICATE ORIGINAL OPERATING LICENCE MARKED "FOR THE FILE" HAS BEEN ISSUED FOR THE SAME VEHICLE. THE SERIAL NUMBER OF THIS FACE VALUE DOCUMENT IS 3440602. THIS DUPLICATE DOCUMENT MUST BE KEPT IN A SAFE PLACE BY THE OPERATOR (NOT IN THE VEHICLE) AND CANNOT BE USED TO PROVIDE ANY FORM OF PUBLIC TRANSPORT SERVICE. K.WHERE THE ORIGINAL OPERATING LICENCE "MARKED FOR THE VEHICLE" IS LOST OR DAMAGED, THE HOLDER MUST IMMEDIATELY APPLY FOR A DUPLICATE OPERATING LICENCE. THE DUPLICATE ORIGINAL OPERATING LICENCE MARKED "FOR THE FILE" MAY HOWEVER BE USED BY THE OPERATOR DURING COURT CASES TO SHOW THAT THE VEHICLE IS LINKED TO A VALID OPERATING LICENCE. L).WHERE THE DUPLICATE ORIGINAL OPERATING LICENCE MARKED "FOR THE FILE" TS USED TO PROVIDE A PUBLIC TRANSPORT SERVICE WITH A VEHICLE NOT SPECIFIED THEREIN (DIFFERENT REGISTRATION, CHASSIS OR ENGINE NUMBER), THE OPERATING LICENCE WILL BE SUMMARILY WITHDRAWN USING THE PROVISIONS OF SECTION 79 OF THE NATIONAL LAND TRANSPORT ACT (ACT NO.5 OF 2009). IN SUCH CASES, THE OPERATOR WILL HAVE TO SURRENDER BOTH ORIGINAL OPERATING LICENCES AS WELL AS DISTINGUISHING MARKS RELATING TO THE SERVICE. OP.8246974. (2) G.A.B.S. (PTY) LTD ID NO 920123407. (3) DISTRICT: GANYESA. POSTAL ADDRESS: P.O. BOX 1795, CAPE TOWN, 8000. (4) NEW APPLICATION. (5) 1 X 91 PASSENGERS. (6) THE CONVEYANCE OF PERSONS ON A PARTICULAR BUS ROUTE. (7) AUTHORITY: BUS ROUTES: ****** PASSENGERS AND THEIR PERSONAL EFFECTS, LUGGAGE AND PARCELS WITHIN THE MAGISTERIAL DISTRICTS OF THE CAPE, WYNBERG, BELLVILLE, SIMONSTOWN, GOODWOOD AND KUILSRIVER AND PASSENGERS AND THEIR PERSONAL EFFECTS, LUGGAGE AND

PARCELS OVER THE FOLLOWING ROUTES CITY - BLOUBERG - MELKBOSSTRAND - FROM RIEBEECK STREET, ADDERLEY STREET, HEERENGRACHT, HERTZOG BOULEVARD, PIROW STREET, NATIONAL ROAD, MARINE DRIVE, PAARDEN ISLAND ROAD, CARLISLE STREET, NEPTUNE STREET, SERVICE ROAD, SECTION STREET, KOEBERG ROAD TO KILLARNEY, THEN BLOUBERG MAIN ROAD, OTTO DU PLESSIS DRIVE, SIR DAVID BAIRD DRIVE, BLOUBERG, THEN ALONG SIR BAIRD DRIVE, OTTO DU PLESSIS DRIVE, 11TH AVENUE (MELKBOSSTRAND), MOSTERT STREET, TO TERMINUS ΤN 6TH AVENUE: RETURNING VIA 6TH AVENUE, OTTO DU PLESSIS DRIVE, THEN SAME ROUTE AS FAR AS HEERENGRACHT, HANS STRIJDOM AVENUE, LONG STREET TO RIEBEECK STREET. SCOTTSDENE (KRAAIFONTEIN) - HOCROFT FARM - DURBANVILLE FROM SCOTTSDENE (KRAAIFONTEIN) ALONG THE OLD PAARL ROAD LEFT INTO AND ALONG THE FISANTEKRAAL - AGTER PAARL ROAD THEN LEFT INTO AND ALONG THE MALMESBURY - DURBANVILLE ROAD TO A TERMINAL POINT IN DURBANVILLE. RETURN VIA THE SAME ROUTE. BELLVILLE STATION - KRAAIFONTEIN - SCOTTSDENE AND DE NOVO FROM BLANCKENBERG STREET AND/OR CHARL MALAN STREET ALONG RAILWAY STREET, WILSHAMER STREET, CHARL MALAN STREET, DURBAN STREET, VOORTREKKER ROAD, OLD PAARL ROAD, AS FAR AS DE NOVO - RETURNING VIA OLD PAARL ROAD, VOORTREKKER ROAD, DURBAN STREET, RAILWAY STREET, BLANCKENBERG STREET AND WILSHAMMER STREET TO CHARL MALAN STREET. BELLVILLE STATION - BLACKHEATH - LAYMORE FARM FROM BELLVILLE STATION, VIA SOUTH STREET, BLANCKENBERG STREET, WILSHAMMER STREET, CHARL MALAN STREET, VOORTREKKER ROAD, STRAND ROAD, STATION ROAD TO KUILS RIVER STATION, RETURNING TO STRAND ROAD AND CONTINUING AS FAR AS: A. JUNCTION OF WIMBLEDON ROAD, THEN ALONG WIMBLEDON ROAD TO B.M.C. MOTOR COMPANY WORKS, RETURNING VIA SAME ROUTE TO BELLVILLE STATION. B. LAYMORE FARM, RETURNING VIA SAME ROUTE TO BELLVILLE STATION. EERSTE RIVER - KLEINVLEI FROM EERSTE RIVER STATION VIA THE STRAND ROAD THEN ALONG KLEINVLEI STREET AND KEEROM STREET TO A POINT AT THE END OF THE EXISTING KEEROM STREET NEAR ITS INTERSECTION WITH PROTEA AVENUE. RETURN VIA THE SAME ROUTE TO EERSTE RIVER STATION. MOWBRAY - CALTEX REFINERY - POTSDAM ***** FROM MOWBRAY VIA DURBAN ROAD, KLIPFONTEIN ROAD, ATHLONE, KLIPFONTEIN ROAD, VANGUARD DRIVE, GUNNERS CIRCLE, VANGUARD DRIVE AND BOUNDARY ROAD AND MALMESBURY NATIONAL ROAD (N7), TO CALTEX (AFRICA) LIMITED REFINERY AND POTSDAM. KILLARNEY - NUCLEAR POWER STATION AT DUINEFONTEIN

FROM THE CAMBRIDGE HOTEL, MILNERTON VIA KOEBERG ROAD TO KILLARNEY THEN VTA BLOUBERG MAIN ROAD, OTTO DU PLESSIS DRIVE, SIR DAVID BAIRD DRIVE, BLOUBERG THEN ALONG SIR DAVID BAIRD DRIVE, OTTO DU PLESSIS DRIVE, 11TH AVENUE (MELKBOSSTRAND) MOSTERT STREET AS FAR AS MELKBOSSTRAND TERMINUS IN 6TH AVENUE THEN ALONG THE DUINEFONTEIN ROAD AS FAR AS THE NUCLEAR POWER STATION AT DUINEFONTEIN. RETURN VIA THE SAME ROUTE. HANOVER PARK - FIRGROVE (DIRECT) ***** FROM FIRGROVE STATION ROAD, INTO VOORTREKKER ROAD PASS FAURE STATION, LEFT INTO THE STELLENBOSCH NATIONAL ROAD, RIGHT INTO OLD STRAND ROAD, LEFT INTO THE KUILS RIVER NATIONAL ROAD, RIGHT INTO THE SWARTKLIP ROAD, OVER THE RAILWAY CROSSING TO CROSSROADS AT PHILIPPI. ALONG LANSDOWNE ROAD INTO HANOVER PARK AVENUE, SURRAN ROAD, STONELANDS ROAD, LONSTON ROAD, TO A TERMINAL POINT IN LANSPORT ROAD, HANOVER PARK TERMINUS. RETURN VIA THE SAME ROUTE. FIRGROVE - HANOVER PARK (VIA COAST ROAD) FROM FIRGROVE STATION VIA OLD STRAND ROAD LEFT INTO AND ALONG STELLENBOSCH ROAD OVER NATIONAL ROAD (N2) BRIDGE INTO THE COASTAL ROAD (BADEN POWELL DRIVE) RIGHT INTO AND ALONG SWARTKLIP ROAD LEFT INTO LANSDOWNE ROAD RIGHT INTO HEIN ROAD LEFT INTO LANSDOWNE ROAD AS FAR AS HANOVER PARK TERMINUS. RETURN VIA THE SAME ROUTE. DASSENBERG - KILLARNEY FROM DASSENBERG - SIDING AND CHATSWORTH ALONG THE LOCAL ROAD TO ITS INTERSECTION WITH CAPE TOWN/MALMESBURY NATIONAL ROAD (N7) ALONG THE NATIONAL ROAD TO ITS INTERSECTION WITHIN THE ROAD LEADING TO POTSDAM. THROUGH POTSDAM TO AN INTERCHANGE POINT AT KILLARNEY. RETURN VIA SAME ROUTE. KILLARNEY - HANOVER PARK ***** FROM KILLARNEY VIA KOEBERG ROAD, PLATTERKLOOF ROAD, MALMESBURY NATIONAL ROAD (N7), VANGUARD DRIVE, HEIN ROAD AND LANSDOWNE ROAD TO HANOVER PARK TERMINUS. RETURN VIA SAME ROUTE. DASSENBERG SIDING - CAPE TOWN VIA NATIONAL ROAD FROM DASSENBERG SIDING VIA CHATSWORTH AND GROENRIVIER ONTO AND ALONG THE NATIONAL ROAD (N7), KOEBERG ROAD, VOORTREKKER ROAD, ALBERT ROAD, RUSSEL STREET, SIR LOWRY ROAD, PIROW STREET OVER PIROW BRIDGE TO TERMINAL POINT ON THE CAPE TOWN GOLDEN ACRE. RETURN VIA THE SAME ROUTE, SUBJECT TO THE CONDITION THAT ON THE FORWARD JOURNEY TO CAPE TOWN NO PASSENGERS BE PICKED UP ALONG THE NATIONAL ROAD (N7) AND ON THE RETURN JOURNEY FROM CAPE TOWN NO PASSENGERS BE SET DOWN ALONG THE NATIONAL ROAD (N7). MALMESBURY ROUTE DESCRIPTION: ****** A) MALMESBURY VIA ABBOTSDALE/KILLARNEY - CAPE TOWN DEPART MALMESBURY TERMINUS IN ZAMIA STREET, LEFT JAKARANDA, LEFT UNKNOWN

No. 35418 521

STREET, LEFT IRIS, RIGHT GARDENIA, RIGHT HANEKOM, LEFT LEEUBEKKIE, LEFT HIVICUS, RIGHT GARDENIA, LEFT FRAISIA, LEFT ACRELAAN, RIGHT JAKARANDA, RIGHT ACACIA, LEFT DISIA, RIGHT ABBOTSDALE ROAD, LEFT N7, RIGHT POTSDAM, KOEBERG ROAD, (VIA KILLARNEY) KOEBERG ROAD, RIGHT VOORTREKKER ROAD, RIGHT AROUND SALT RIVER TRAFFIC CIRCLE INTO ALBERT ROAD, NEWMARKET ROAD, STRAND STREET EXT., LEFT BUITEKANT STREET TO CAPE TOWN, GOLDEN ACRE. B) CAPE TOWN - MALOMESBURY VIA KILLARNEY/ABBOTSDALE DEPART FROM CAPE GOLDEN ACRE, TO BUITEKANT STREET RIGHT STRAND STREET EXT. NEWMARKET ROAD, ALBERT ROAD, INTO SALT RIVER TRAFFIC CIRCLE ARUND LEFT VOORTREKKER ROAD, LEFT KOEBERG ROAD (VIA KILLARNEY) KOEBERG ROAD, POTSDAM, LEFT N7 RIGHT ABBOTDALE ROAD, LEFT DISIA, RIGHT ACACIA, LEFT JAKARANDA, LEFT ACRELAAN RIGHT FRAISIA RIGHT GARDENIA LEFT HIVICUS, RIGHT LEEUBEKKIE RIGHT HANEKOM LEFT GARDENIA, LEFT IRIS, RIGHT UNKNOWN STREET, RIGHT JAKARANDA, RIGHT ZAMIA STREET, TO MALMESBURY TERM. C) CAPE TOWN - WESBANK (MALMESBURY) VIA KILLARNEY/ABBOTSDALE DEPART FROM CAPE TOWN TO BUITEKANT STREET RIGHT, RIGHT STRAND STREET EXT., NEWMARKET ROAD, ALBERT ROAD, INTO SALT RIVER TRAFFIC CIRCLE AROUND LEFT VOORTREKKER ROAD, LEFT KOEBERG (VIA KILLARNEY) KOEBERG ROAD, POTSDAM, LEFT N7 RIGHT ABBOTSDALE ROAD, LEFT DISIA, RIGHT ACACIA, LEFT JAKARANDA, LEFT ACRELAAN, RIGHT FRAISIA, RIGHT GARDENIA, LEFT HIVICUS, RIGHT LEEUBEKKIE, RIGHT HANEKOM, LEFT GARDENIA, LEFT IRIS, RIGHT UNKNOWN STREET, RIGHT JAKARANDA, RIGHT ZAMIA STREET, IN VIA MALMESBURY TERM VIA IRIS ROAD, ALPHA, RIGHT MYRTLE ROAD, RIGHT THEN WESTBANK PARKING AREA. D) WESBANK (MALMESBURY) - CAPE TOWN VIA ABBOTSDALE/KILLARNEY DEPART FROM WESBANK PARKING AREA, THEN LEFT MYRTLE ROAD, RIGHT ALPHA, IRIS ROAD VIA MALMESBURY TERMINUS IN ZAMIA STREET, LEFT JAKARANDA, LEFT UNKNOWN STREET, LEFT IRIS, RIGHT GARDENIA, RIGHT HANEKOM, LEFT LEEUBEKKIE, LEFT HIVICUS, RIGHT GARDENIA, LEFT FRAISIA, LEFT ACRELAAN, RIGHT JAKARANDA, RIGHT ACACIA, LEFT DISIA, RIGHT ABBOTSDALE ROAD, LEFT N7, RIGHT POTSDAM, KOEBERG ROAD, (VIA KILLLARNEY) KOEBERG ROAD, RIGHT VOORTREKKER ROAD, RIGHT AROUND SALT RIVER TRAFFIC CIRCLE INTO ALBERT ROAD, NEWMARKET ROAD, STRAND STREET EXT., LEFT BUITEKANT STREET TO CAPE TOWN GOLDEN ACRE. E) MALMESBURY - A.D.E. VIA ABBOTSDALE/KALBASKRAAL/ATLANTIS IND DEPART MALMESBURY TERMINUS IN ZAMIA STREET, LEFT JAKARANDA, LEFT UNKNOWN STREET, LEFT IRIS, RIGHT GARDENIA, RIGHT HANEKOM, LEFT LEEUBEKKIE, LEFT HIVICUS, RIGHT GARDENIA, LEFT FRAISIA, LEFT ACRELAAN, RIGHT JAKARANDA, RIGHT ACACIA, LEFT DISIA, RIGHT ABBOTSDALE ROAD, LEFT N7, LEFT INTO KALBASKRAAL ROAD, THEN RETURN VIA KALBASKRAAL ROAD TOWARDS N7, THEN TURN LEFT ONTO N7, RIGHT KLEIN DASSENBERG DRIVE, RIGHT MELKBOS (ATLANTIS IND), LEFT CHRISTOPHER STARKE, THEN ACROSS CHAREL UYS INTO CHRISTOPHER STARKE, LEFT JOHN VAN NIEKERK, THEN OVER CHAREL UYS INTO JOHAN VAN NIEKERK, THEN RIGHT NEIL HARE, RIGHT CHARLES PIERS, RIGHT VIA WILLIAM GOURLAY TO A.D.E. F) A.D.E. MALMESBURY VIA ATLANTIS IND/KALBASKRAAL/ABBOTSDALE DEPART FROM A.D.E. TO GOURLAY WILLIAM VIA LEFT CHARLES PIERS, LEFT NEIL HARE, THEN LEFT JOHN VAN NIEKERK, INTO CHAREL UYS, THEN OVER JOHAN VAN

NIEKERK, CHRISTOPHER STARKE, INTO CHAREL UYS, THEN CHRISTOPHER STARKE, RIGHT (ATLANTIS IND) MELKBOS LEFT KLEIN DASSENBERG DRIVE, LEFT N7 ONTO TURN RIGHT N7 RIGHT TOWARDS KALBASKRAAL ROAD, VIA THEN RETURN RIGHT ABBOTSDALE ROAD, LEFT DISIA, RIGHT ACACIA, LEFT JAKARANDA, LEFT ACRELAAN, RIGHT FRAISIA, RIGHT GARDENIA, LEFT HIVICUS, RIGHT LEEUBEKKIE RIGHT HANEKOM, LEFT GARDENIA, LEFT IRIS, RIGHT UNKNOWN STREET, JAKARANDA, RIGHT ZAMIA STREET, TO MALMESBURY TERM. G) MALMESBURY VIA ABBOTSDALE/KALBASKRAAL/KILLARNEY - CAPE TOWN DEPART MALMESBURY TERMINUS IN ZAMIA STREET, LEFT JAKARANDA, LEFT UNKNOWN STREET, LEFT IRIS, RIGHT GARDENIA, RIGHT HANEKOM, GARDENIA, RIGHT HANEKOM, LEFT LEEUBEKKIE, LEFT HIVICUS, RIGHT GARDENIA, LEFT FRAISIA, LEFT ACRELAAN, RIGHT JAKARANDA, RIGHT ACACIA, LEFT DISIA, RIGHT ABBOTSDALE ROAD, LEFT Ν7, RIGHT POTSDAM, KOEBERG ROAD, (VIA KILLARNEY) KOEBERG ROAD, RIGHT VOORTREKKER ROAD, RIGHT AROUND SALT RIVER TRAFFIC CIRCLE INTO ALBERT ROAD, NEWMARKET ROAD, STRAND STREET EXT., LEFT BUITEKANT STREET TO CAPE TOWN GOLDEN ACRE. H) CAPE TOWN - MALMESBURY VIA KILLARNEY / KALBASKRAAL / ABBOTSDALE DEPART FROM CAPE TOWN GOLDEN ACRE TO BUITEKANT STREET, RIGHT STRAND STREET. EXT NEWMARKET ROAD, ALBERT ROAD, INTO SALT RIVER TRAFFIC CIRCLE AROUND LEFT VOORTREKKER ROAD, LEFT KOEBERG ROAD, (VIA KILLARNEY) KOEBERG ROAD, POTSDAM LEFT N7 RIGHT ABBOTSDALE ROAD, LEFT DISIA LEFT JARKANDA, RIGHT ACRELAAN, RIGHT FRAISIA, RIGHT GARDENIA LEFT HIVICUS, RIGHT LEEUBEKKIE, RIGHT HANEKOM, LEFT GARDENIA, LEFT IRIS RIGHT UNKNOWN STREET, RIGHT JAKARANDA, RIGHT ZAMIA STREET, TO MALMESBURY TERM. I) MALMESBURY - PHILIDELHIA ***** DEPART MALMESBURY TERMINUS VIA MALMESBURY MAIN ROAD, LEFT OLD MAMRE/DARLING ROAD, LEFT PHILAPDELPHIA ROAD TO PHILADELPHIA TERMINUS. J) PHILADELPHIA - MALMESBURY DEPART FROM RIGHT PHILAPDELPHIA ROAD TO PHILADELPHIA TERMINUS, RIGHT OLD MAMRE/DARLING ROAD, MALMESBURY TERMINUS VIA MALMESBURY MAIN ROAD. K) MALMESBURY - DASSENBERG VIA ABBOTSDALE/KALBASKRAAL DEPART MALMESBURY TERMINUS IN ZAMIA STREET, LEFT JAKARANDA, LEFT UNKNOWN STREET, LEFT IRIS, RIGHT GARDENIA, RIGHT HANEKOM, LEFT LEEUBEKKIE, LEFT HIVICUS, RIGHT GARDENIA, LEFT FRAISIA, LEFT ACRELAAN, RIGHT JAKARANDA, RIGHT ACACIA, LEFT DISIA, RIGHT ABBOTSDALE ROAD, RIGHT N7 LEFT DASSENBERG MAIN ROAD TO DASSENBERG TERMINUS L) DASSENBERG - MALMESBURY DEPART FROM DASSENBERG TERM TO DASSEBERG MAIN ROAD, RIGHT DARLING ROAD/OLD MAMRE INTO MALMESBURY ROAD, VIA MALMESBURY. M) MALMESBURY - DASSENBERG

DEPART MALMESBURY TERMINUS VIA MALMESBURY ROAD LEFT INTO OLD MAMRE/DARLING ROAD, LEFT DASSENBERG MAIN ROAD TO DASSENBERG TERMINUS. N) CHATSWORTH VIA DASSENBERG - MALMESBURY DEPART CHATSWORTH TERMINUS IN QUEENS ROAD, LEFT HUDSONSEN ROAD, RIGHT 1ST AVENUE, LEFT MALMESBURY ROAD, RIGHT LINKS, RIGHT MOUNTVIEW ROAD, RIGHT 2ND AVENUE, LEFT ABBOT STREET, RIGHT 5TH AVENUE INTO CHATSWORTH MAIN ROAD, LEFT DASSENBERG MAIN ROAD, LEFT N7, VIA MALMESBURY ROAD TO MALMESBURY TERMINUS. O) MALMESBURY - CHATSWORTH VIA DASSENBERG DEPART FROM MALMESBURY TERMINUS TO MALMESBURY ROAD VIA N7 RIGHT DASSENBERG MAIN ROAD, RIGHT CHARTWORTH MAIN ROAD, INTO 5TH AVENUE, LEFT ABBOT STREET, RIGHT 2ND AVENUE LEFT MOUNTVIEW ROAD LEFT LINKS, LEFT MALMESBURY ROAD, RIGHT 1ST AVENUE, LEFT HUDSONSEN ROAD, RIGHT QUEENS ROAD, IN CHATWORTH TERM. P) DARLING - MALMESBURY ***** DEPART DARLING TERMINUS IN 17TH AVENUE, LEFT DURBAN ROAD, LEFT CALEDON, RIGHT CHURCH STREET, LEFT INTO OLD MAMRE/DARLING STREET, LEFT MALMESBURY ROAD TO TERMINUS. Q) MALMESBURY - DARLING ***** DEPART FROM TERMINUS TO MALMESBURY RIGHT DARLING/OLD MAMRE INTO RIGHT CHURCH STREET LEFT CALEDON, RIGHT DURBAN ROAD, RIGHT 17TH AVENUE DARLING TERMINUS. MALMESBURY - CAPE TOWN ***************** NOT MORE THAN 15 RESIDENTS OF MALMESBURY AND KALBASKRAAL AND RESIDENTS OF MALMESBURY, ABBOTSDALE, KALBASKRAAL AND VAN SCHOORSDRIF - EMPLOYED OR AT SCHOOL IN CAPE TOWN AND VICINITY - BETWEEN WESBANK, MALMESBURY AND THE STATION DECK, CAPE TOWN VIA - THE SAME ROUTE. ABBOTSDALE - CAPE TOWN ***** FROM MALMESBURY ALONG NATIONAL ROAD, AS FAR AS ROAD LEADING TO ABBOTSDALE. THEN THROUGH ABBOTSDALE AND KALBASKRAAL BACK INTO AND ALONG THE NATIONAL ROAD, TYGERVALLEY ROAD, KOEBERG ROAD, THROUGH MILNERTON AND BROOKLYN INTO MAITLAND THEN VIA VOORTREKKER ROAD, ALBERT ROAD, RUSSEL STREET, SIR LOWRY ROAD AND PIROW STREET, TO TERMINAL POINT ON THE CAPE TOWN STATION DECK. RETURNING VIA THE SAME ROUTE AS FAR AS THE TERMINAL POINT IN ABBOTSDALE, THEN BACK ONTO AND ALONG THE OLD CAPE TOWN/MALMESBURY ROAD INTO MALMESBURY. PHILADELPHIA - CAPE TOWN ***** FROM MALMESBURY ALONG THE OLD MALMESBURY/CAPE TOWN ROAD AS FAR AS THE ROAD LEADING INTO ABBOTSDALE - RETURNING TO MALMESBURY VIA THE SAME ROUTE AND THEN VIA NATIONAL ROAD, THROUGH PHILADELPHIA TO VAN SCHOORSDRIFT, THEN VIA STEELWATER AND KALKFONTEIN, BACK ONTO AND ALONG THE NATIONAL ROAD AND KOEBERG ROAD, THROUGH MILNERTON INTO MAITLAND, THEN VIA VOORTREKKER ROAD, ALBERT ROAD, RUSSEL STREET, SIR LOWRY ROAD AND PIROW STREET TO TERMINAL

POINT ON THE CAPE TOWN STATION DECK. RETURNING VIA THE SAME ROUTE AS FAR AS THE TERMINAL POINT IN ABBOTSDALE THEN BACK ONTO AND ALONG THE NATIONAL ROAD INTO MALMESBURY. KALBASKRAAL - CAPE TOWN ***** FROM MALMESBURY ALONG OLD MALMESBURY/CAPE TOWN ROAD INTO ABBOTSDALE THEN RETURNING TO AND ALONG SAME ROAD THROUGH KALBASKRAAL ONTO AND ALONG THE NATIONAL ROAD, TIGERVALLEY ROAD AND KOEBERG ROAD, THROUGH MILNERTON INTO MAITLAND THEN VIA VOORTREKKER ROAD, ALBERT ROAD, RUSSEL STREET, SIR LOWRY ROAD, PIROW STREET TO TERMINAL POINT ON THE CAPE TOWN STATION DECK. RETURNING VIA THE SAME ROUTE. MALMESBURY - CAPE TOWN (NATIONAL ROAD) FROM MALMESBURY ALONG NATIONAL ROAD AND KOEBERG ROAD, THROUGH MILNERTON INTO MAITLAND THEN VIA VOORTREKKER ROAD, ALBERT ROAD, RUSSEL STREET, SIR LOWRY ROAD, PIROW STREET TO TERMINAL POINT ON THE CAPE TOWN STATION DECK. RETURN VIA THE SAME ROUTE. MAMRE - CAPE TOWN (VIA PELLA) -********* FROM MAMRE VIA MAMRE LOCAL ROAD, DARLING ROAD AND MISSION ROAD TO PELLA, BACK ONTO AND ALONG THE DARLING ROAD AND CAPE TOWN/MALMESBURY NATIONAL ROAD, ALONG NATIONAL ROAD AND KOEBERG ROAD THROUGH POTSDAM, KILLARNEY, MILNERTON AND BROOKLYN ONTO VOORTREKKER ROAD, NEWMARKET STREET, RUSSEL STREET, SIR LOWRY ROAD, PIROW STREET, OVER PIROW BRIDGE TO TERMINAL POINT ON CAPE TOWN STATION DECK. RETURN VIA THE SAME ROUTE. MAMRE - CAPE TOWN VIA PELLA, PAARL/CAPE TOWN AND MALMESBURY/CAPE TOWN NATIONAL ROAD: ** FROM MAMRE VIA LOCAL ROAD, DARLING ROAD AND MISSION ROAD INTO PELLA, THEN VIA DARLING ROAD, MALMESBURY/CAPE TOWN NATIONAL ROAD, PAARL/CAPE TOWN NATIONAL ROAD, KOEBERG ROAD, VOORTREKKER ROAD, ALBERT ROAD, NEWMARKET STREET, RUSSEL STREET, SIR LOWRY ROAD, PIROW STREET OVER PIROW BRIDGE TO CAPE TOWN STATION DECK. RETURN VIA THE SAME ROUTE. MAMRE - CAPE TOWN (VIA MELKBOSSTRAND) FROM MAMRE VIA MAMRE LOCAL ROAD AND DARLING ROAD TO ITS INTERSECTION WITH CAPE TOWN/DARLING ROAD, ALONG MELKBOSSTRAND/DARLING ROAD TO MELKBOSSTRAND, THEN ALONG THE COAST ROAD TO BLOUBERGSTRAND, THEN VIA KILLARNEY, MILNERTON AND BROOKLYN ONTO VOORTREKKER ROAD AT MAITLAND, CONTINUING ALONG VOORTREKKER ROAD, ALBERT ROAD, NEWMARKET STREET, RUSSEL STREET, SIR LOWRY ROAD, PIROW STREET OVER PIROW BRIDGE TO TERMINAL POINT ON THE CAPE TOWN STATION DECK. RETURN VIA THE SAME ROUTE. MAMRE - CAPE TOWN (VIA DASSENBERG, CHATSWORTH AND ADDERLEY ROAD) FROM MAMRE VIA SAXONWORLD, CHATSWORTH AND DASSENBERG ONTO NATIONAL ROAD, THEN VIA PHILADELPHIA, ADDERLEY ROAD, DURBANVILLE, BELLVILLE, VOORTREKKER ROAD, ALBERT ROAD, NEWMARKET STREET, RUSSEL STREET, SIR LOWRY ROAD, PIROW STREET OVER PIROW BRIDGE TO TERMINAL POINT ON THE CAPE TOWN STATION DECK. RETURN VIA THE SAME ROUTE. DARLING - MAMRE - CAPE TOWN (VIA PAARDEN EILAND) FROM TERMINAL POINT AT THE ENTRANCE TO THE TOWNSHIP AT DARLING, THROUGH MAMRE ALONG DARLING ROAD TO ITS JUNCTION WITH THE MALMESBURY/CAPE TOWN

NATIONAL ROAD, THEN VIA POTSDAM, KILLARNEY, MILNERTON, KOEBERG ROAD, WYATT STREET (PAARDEN EILAND) SECTION STREET, MARINE DRIVE, TABLE BAY BOULEVARD (WOODSTOCK), LOWER CHURCH STREET, NEW MARKET STREET, RUSSEL STREET, SIR LOWRY ROAD, PIROW STREET, PIROW BRIDGE TO TERMINAL POINT ON CAPE TOWN STATION DECK. RETURN VIA THE SAME ROUTE. NYANGA/GUGULETU TO CALTEX REFINERY/POTSDAM FROM NYANGA TERMINUS VIA GUGULETU AND ROADS NY6 AND NY1 TO KLIPFONTEIN ROAD THEN VIA: (A) VANGUARD DRIVE (AND LANGA) AND GUNNERS CIRCLE; AND/OR (B) NYANGA WEST ROAD, BOUNDARY ROAD, VANGUARD DRIVE, MALMESBURY NATIONAL ROAD TO CALTEX (AFRICA) LIMITED REFINERY AND POTSDAM AND RETURN VIA THE SAME ROUTE. MFULENI TO KUILS RIVER STATION VIA BLACKHEATH STATION: ROUTE A:- FROM MFULENI TOWNSHIP VIA UNNAMED ACCESS ROAD. FROM TOWNSHIP, UNNAMED ROAD, UNNAMED ROAD, UNNAMED ROAD, UNNAMED ROAD, UNNAMED ROAD, UNNAMED ROAD, MAIN ROAD, CAMPAGNE STREET, FABRIEK STREET, UNNAMED ROAD, SAMMY ROAD, STATION ROAD. RETURN VIA THE SAME ROUTE. ROUTE B - MFULENI TO KUILS RIVER STATION VIA NOOIENSFONTEIN ROAD - FROM MFULENI TOWNSHIPS VIA UNNAMED ROAD. FROM TOWNSHIPS, UNNAMED ROAD, NOOIENSFONTEIN ROAD, RAILWAY BRIDGE, DE KUILERN STREET, MURRAY STREET, UNNAMED ROAD, SAMMY ROAD, STATION ROAD. RETURN VIA THE SAME ROUTE. ROUTE C: - MFULENI - NYANGA AND GUGULETU - FROM MFULENI VIA UNNAMED ROAD, THEN ALONG OLD STRAND - CAPE TOWN ROAD TO ITS JUNCTION WITH NATIONAL ROAD N2 AT SWARTKLIP JUNCTION. THEN VIA NATIONAL ROAD N2 AS FAR AS BORCHARDS QUARRY ROAD. THEN ALONG BORCHARDS QUARRY ROAD, NY108, OWEN DRIVE, MILLERS STREET, ZWELITSHA DRIVE, SITHANDATU AVENUE, TERMINUS STREET, NY78, NY1, NY109 TO TERMINUS AT HEIDEVELD STATION. RETURN JOURNEY VIA THE SAME ROUTE. ROUTE D - MFULENI - FAURE - FROM MFULENI VIA UNNAMED ROAD THEN ALONG OLD CAPE TOWN - STRAND ROAD AS FAR AS FAURE. RETURN VIA THE SAME ROUTE. KHAYELITSHA - SOMERSET WEST ***** FROM KHAYELITSHA BUS TERMINUS VIA KHAYELITSHA, LINK ROAD TO SITE C (SITE SERVICE CAMP), THROUGH SITE C TO SWARTKLIP ROAD, RIGHT ONTO KUILS RIVER FREEWAY, ONTO N2 TOWARDS SOMERSET WEST, LEFT R44, RIGHT MAIN ROAD, RIGHT CHURCH STREET TO SOMERSET WEST BUS TERMINUS. RETURN OVER THE REVERSE OF THE ABOUT ROUTE. ATLANTIS ****** A) ATLANTIS - SAXONSEA (INTERNAL) FROM C/O STARKE AND C. UYS VIA C UYS, KERRIA STREET, GARDENIA STREET, OVER CHAREL UYS STREET INTO GARDENIA STREET, GROSVENORE, PALMER, MEERMIN, REYGERSDAL, CHAREL UYS, SAMPSON RIGHT AROUND WESFLEUR, ANNA LANE VIA GROSVENOR TO SAXONSEA TERMINUS AND RETURN. B) ATLANTIS - CNR HEIN AND KLIPFONTEIN ROAD, CAPE TOWN METROPOLITAN AREA ** DEPART SAXONSEA TERMINUS, GROSVENOR, ANNA LANE, BRUTUS, CHAREL UYS, REYGERSDAL, MEERMIN, PALMER AVENUE, GROSVENOR INTO GARDENIA, KERRIA, CHAREL

UYS, DASSENBERG DRIVE, WESTCOAST ROAD, BLAAUWBERG (VIA TABLE VIEW SHOPPING CENTRE), KOEBERG ROAD, (VIA KILLARNEY TERMINUS), MONTAGUE DRIVE, BOSMANDAM ROAD, N7, VANGUARD DRIVE, KLIPFONTEIN ROAD, HEINS ROAD, LANSDOWNE ROAD, OTTERY ROAD, LONEDOWN ROAD, STONELANDS ROADS, SURREN ROAD, HANOVER PARK TERMINUS AND RETURN. C) ATLANTIS (WESFLEUR) - MAMRE AND RETURN FROM A.D.E. VIA WILLIAM GOURLAY, CHARLES PIERS, NIEL HARE ROAD, JOHN VAN NIEKERK STREET, CHAREL UYS DRIVE, CHRISTOPHER STARKE, CHAREL UYS DRIVE, OLD MAMRE/DARLING ROAD, MAMRE MAIN ROAD, AROUND TRAFFIC CIRCLE, ENON ROAD, PARADISE ROAD, SILVERSTREAM ROAD, TO CNR. OLD MAMRE/DARLING ROAD AND RETURN. D) ATLANTIS (WESFLEUR) - MALMESBURY AND RETURN FROM A.D.E. VIA WILLIAM GOURLAY, CHARLES PIERS, NIEL HARE ROAD, JOHN VAN NIEKERK STREET, CHAREL UYS, JOHAN VAN NIEKERK STREET, CHRISTOPHER STARKE, CHAREL UYS, MELKBOS STREET (ATLANTIS INDUSTRIA), KLEIN DASSENBERG DRIVE, Ν7 TOWARDS KALBASKRAAL ROAD, ONTO KALBASKRAAL ROAD, N7, ABBOTSDALE ROAD, DISIA STREET, ACACIA STREET, JAKARANDA STREET, ACRELAAN, FRAISIA STREET, GARDENTA STREET, HIVICUS STREET, LEEUBEKKIE STREET, HANEKOM STREET, GARDENIA STREET, IRIS STREET, JAKARANDA STREET, ZAMIA STRAAT, MALMESBURY TERMINUS AND RETURN. TO AND FROM MITCHELLS PLAIN ***** A) MITCHELLS PLAIN - NYANGA STATION ********************************* FROM THE TERMINUS IN MITCHELLS PLAIN (TOWN CENTRE), EISLEBEN ROAD OR WELTEVREDEN ROAD, LANSDOWNE ROAD, DUINEFONTEIN ROAD, NYANGA STATION AND RETURN. B) MITCHELLS PLAIN - MANNENBERG TERMINUS MITCHELLS PLAIN TERMINUS (TOWN CENTRE), EISLEBEN ROAD OR WELTEVREDEN ROAD. LANSDOWNE ROAD, VYGEKRAAL STREET, MANENBERG TERMINUS AND RETURN. C) MITCHELLS PLAIN - BLUE WATERS HOLIDAY RESORT ***** FROM TERMINUS IN MITCHELLS PLAIN (TOWN CENTRE), VIA SWARTKLIP ROAD TO THE MUNICIPAL OFFICE IN BLUE WATERS HOLIDAY RESORT AND RETURN. D) MITCHELLS PLAIN - SWARTKLIP INDUSTRIA FROM TERMINUS IN MITCHELLS PLAIN (TOWN CENTRE) VIA MORGENSTER TO THE TERMINUS AT SWARTKLIP INDUSTRIA AREA AND RETURN. E) MITCHELLS PLAIN - CROSSROADS FROM TERMINUS IN MITCHELLS PLAIN (TOWN CENTRE) VIA EISLEBEN ROAD TO TERMINUS IN CROSSROADS AND RETURN. F) MITCHELLS PLAIN TERMINUS - MITCHELLS PLAIN RAILWAY STATION BETWEEN TERMINUS IN MITCHELLS PLAIN (TOWN CENTRE) AND THE RAILWAY STATION IN MITCHELLS PLAIN AND RETURN. G) MITCHELLS PLAIN INTERNAL ROUTE

LENTEGEUR STATION BUS TERMINUS, LAVENDER ROAD, MERRYDALE ROAD, SNAPDRAGON ROAD, EISLEBEN ROAD, EROS WAY, MITCHELL AVENUE, MORGENSTER ROAD, WESTGATE MALL, MORGENSTER ROAD, DAGBREEK STREET, PARK ROAD, THE CEDARS, WELTEVREDEN, SPINE ROAD, CARAVELLE ROAD, MERRYDALE ROAD, SPINE ROAD, KATDORING STREET 6TH AVENUE 7TH AVENUE, TOWN CENTRE TERMINUS AND RETURN. H) STRANDFONTEIN - BUCK ROAD TERMINUS FROM STRANDFONTEIN (SUBURB OF MITCHELLS PLAIN) VIA STRANDFONTEIN ROAD, FIFTH AVENUE TO BUCK ROAD TERMINUS AND RETURN. I) STRANDFONTEIN - HANOVER PARK TERMINUS ***** FROM STRANDFONTEIN (SUBURB OF MITCHELLS PLAIN) VIA STRANDFONTEIN ROAD, WETTON CIRCLE, LANSDOWNE ROAD TO HANOVER PARK TERMINUS AND RETURN TO STRANDFONTEIN. J) STRANDFONTEIN - MUIZENBERG FROM STRANDFONTEIN (SUBURB OF MITCHELLS PLAIN) VIA BADEN POWELL DRIVE, ROYAL ROAD, BEACH ROAD TO ATLANTIC ROAD TERMINUS, MUIZENBERG AND RETURN VIA THE SAME ROUTE. K) MITCHELLS PLAIN - ATHLONE INDUSTRIA ***** FROM MITCHELLS PLAIN (TOWN CENTRE) VIA WELTEVREDEN ROAD, LANSDOWNE ROAD, VANGUARD DRIVE, NEW TURFHALL ROAD, DAVID STREET, NOLL STREET, ANGELA STREET AND CLAUDE STREET TO ATHLONE INDUSTRIA AND RETURN VIA THE SAME ROUTE. THE FOLLOWING CONDITIONS ARE IMPOSED ON THIS OPERATING LICENCE IN RESPECT OF SCHEDULED BUS SERVICES. THE OPERATING LICENCE IS ISSUED FOR A PERIOD OF FIVE YEARS OR UNTIL THE CURRENT INTERIM CONTRACT IS REPLACED BY A NEGOTIATED CONTRACT (ENTERED INTO BETWEEN THE CITY OF CAPE TOWN AND THE GOLDEN ARROW BUS SERVICES) AS CONTEMPLATED IN SECTION 41 OF THE NATIONAL LAND TRANSPORT ACT (ACT 5 OF 2009), WHICHEVER OCCURS FIRST. WHERE THE INTERIM CONTRACT BETWEEN THE PROVINCIAL GOVERNMENT AND THE OPERATING LICENCE HOLDER (INCLUDING ALL ADDENDUMS TO THIS CONTRACT) IS TERMINATED, THE OPERATING LICENCE WILL BE CANCELLED SUMMARILY. WHERE THE INTERIM CONTRACT IS AMENDED SO AS TO CHANGE THE AUTHORITY CONVEYED BY THE OPERATING LICENCE, OR TO EXTEND THE DURATION OF THE CONTRACT, THE PROVINCIAL REGULATORY ENTITY MUST AMEND THE OPERATING LICENCE ACCORDINGLY. THE SERVICE TO WHICH THE OPERATING LICENCE RELATES MUST BE PROVIDED IN ACCORDANCE WITH THE VEHICLE OPERATOR AGREEMENT ENTERED INTO BETWEEN THE PROVINCIAL GOVERNMENT AND THE OPERATING LICENCE HOLDER. CHARTER SERVICE ******** 1.FROM POINTS WITHIN A RADIUS OF 20 KM FROM THE OPERATOR'S PLACE OF BUSINESS AT CHRISTOPHER STARK ROAD, ATLANTIS TO PLACES SITUATED WITHIN AN AREA WITH A RADIUS OF 240 KILOMETRES AND RETURN. 2.FROM POINTS WITHIN A RADIUS OF 67 KM FROM THE OPERATOR'S PLACE OF BUSINESS AT 103 BOFORS CIRCLE, EPPING INDUSTRIA TO PLACES SITUATED WITHIN AN AREA WITH A RADIUS OF 240 KILOMETRES AND RETURN. 3.FROM POINTS WITHIN THE MAGISTERIAL DISTRICTS OF BELLVILLE, CAPE TOWN, SIMONSTOWN, WYNBERG, GOODWOOD, KUILS RIVER AND BRACKENFELL TO PLACES SITUATED WITHIN AN AREA WITH A RADIUS OF 240 KILOMETRES AND RETURN

4.FROM POINTS WITHIN A RADIUS OF 20KM FROM MAMRE TO PLACES SITUATED WITHIN AN AREA WITH A RADIUS OF 240 KILOMETRES AND RETURN. CONVEYANCE BY TENDER OR CONTRACT: CONVEYANCE UNDERTAKEN AS AND WHEN REQUIRED - THE CONVEYANCE BY CONTRACT OR AGREEMENT WITH ANY INDUSTRIAL OR COMMERCIAL CONCERN ON THE FOLLOWING ROUTES: (A) WITHIN THE MAGISTERIAL DISTRICT OF THE CAPE, BELLVILLE, WYNBERG, GOODWOOD, KUILS RIVER AND SIMONSTOWN OF THE EMPLOYEES IN THE EMPLOY OF SUCH CONCERN BETWEEN RESIDENTIAL AREA AND PLACE OF EMPLOYMENT WITHIN THE MAGISTERIAL DISTRICTS OF THE CAPE, BELLVILLE, WYNBERG, GOODWOOD, KUILS RIVER AND SIMONSTOWN ALONG ANY EXISTING BUS ROUTE OPERATED BY THE HOLDER OR ALONG ANY COMBINATION OF SUCH ROUTES WITH A DEVIATION FROM OR TO POINTS SITUATED ON EXISTING BUS ROUTES TO OR FROM POINTS SITUATED WITHIN A RADTUS OF 3 KM FROM SUCH ROUTES AND RETURN. TIMETABLE: AS AND WHEN REQUIRED. SCALE OF CHARGES: AS CONTRACTED (B) PERSONS ATTENDING SOCIAL FUNCTIONS OR OTHER PLACES OF AMUSEMENT OR SIGHTSEEING TOURS TO PLACES OF INTEREST OR ATTENDING PICNICS AND SPORTS. FROM ANY PLACE SITUATED NOT MORE THAN 2KM FROM ANY OTHER PLACE SITUATED NOT MORE THAN 2 KM FROM AN EXISTING AUTHORISED ROUTE OF THE HOLDER. (C) PERSONS ATTENDING HOSPITALS OR CLINICS FOR THE PURPOSE OF RECEIVING MEDICAL TREATMENT OR UNDERGOING MEDICAL EXAMINATIONS FROM ANY PLACE SITUATED NOT MORE THAN 2 KM FROM ANY EXISTING AUTHORISED ROUTE OR THE HOLDER TO HOSPITALS OR CLINICS SITUATED NOT MORE THAN 2KM FROM AN EXISTING AUTHORISED ROUTE OF THE HOLDER AND RETURN. GENERIC CONDITIONS IMPOSED ON THIS OPERATING LICENCE IN TERMS OF SECTION 57(5) OF THE NLTA 5/2009: A). THAT THE SERVICE AUTHORIZED BY THE OPERATING LICENCE IS PROVIDED WITH Α VEHICLE THAT IS AT ALL TIMES COMPLIANT WITH THE CONDITIONS OF THE NATIONAL ROAD TRAFFIC ACT (93 OF 1996) AND THE NATIONAL LAND TRANSPORT ACT (ACT 5 OF 2009). B).THAT THE SERVICE AUTHORIZED BY THE OPERATING LICENCES IS AT ALL TIMES PROVIDED IN A MANNER THAT IS SAFE FOR PASSENGERS AND THAT PASSENGERS ARE ΑT ALL TIMES TREATED WITH RESPECT AND DIGNITY. C).THAT THE OPERATING LICENCE ONLY BE USED IN RESPECT OF THE VEHICLE SPECIFIED THEREIN. D).THE OPERATOR MUST ENSURE THAT THE DRIVER OF THE VEHICLE SPECIFIED IN THE OPERATING LICENCE IS PROPERLY LICENCED AND HOLD THE REQUIRED PROFESSIONAL DRIVING PERMIT (PRDP). E).THAT THE OPERATOR AND HIS OR HER AUTHORISED EMPLOYEES ALWAYS MAINTAIN GOOD RELATIONS WITH THE GOVERNMENT DEPARTMENTS. F). THE OPERATOR OR HIS OR HER AUTHORISED EMPLOYEES MAY NOT THREATEN OR INTIMIDATE ANY PERSON OR FELLOW OPERATORS. G).WHERE THE OPERATOR OR HIS OR HER AUTHORISED EMPLOYEES IS INVOLVED IN

VIOLENT CONFRONTATIONS, THE OPERATING LICENCE WILL BE SUMMARILY CANCELLED USING THE PROVISIONS OF SECTION 79 OF THE NLTA. H).THE OPERATOR AND HIS OR HER AUTHORISED EMPLOYEES MAY NOT DISRUPT ANY GOVERNMENT MEETINGS. I).THE VEHICLE SPECIFIED IN THIS OPERATING LICENCE IS REGISTERED IN THE NAME OF THE OPERATING LICENCE HOLDER J).A DUPLICATE ORIGINAL OPERATING LICENCE MARKED "FOR THE FILE" HAS BEEN ISSUED FOR THE SAME VEHICLE. THE SERIAL NUMBER OF THIS FACE VALUE DOCUMENT IS 3440602. THIS DUPLICATE DOCUMENT MUST BE KEPT IN A SAFE PLACE BY THE OPERATOR (NOT IN THE VEHICLE) AND CANNOT BE USED TO PROVIDE ANY FORM OF PUBLIC TRANSPORT SERVICE. K.WHERE THE ORIGINAL OPERATING LICENCE "MARKED FOR THE VEHICLE" IS LOST OR DAMAGED, THE HOLDER MUST IMMEDIATELY APPLY FOR A DUPLICATE OPERATING LICENCE. THE DUPLICATE ORIGINAL OPERATING LICENCE MARKED "FOR THE FILE" MAY HOWEVER BE USED BY THE OPERATOR DURING COURT CASES TO SHOW THAT THE VEHICLE IS LINKED TO A VALID OPERATING LICENCE. L).WHERE THE DUPLICATE ORIGINAL OPERATING LICENCE MARKED "FOR THE FILE" TS USED TO PROVIDE A PUBLIC TRANSPORT SERVICE WITH A VEHICLE NOT SPECIFIED THEREIN (DIFFERENT REGISTRATION, CHASSIS OR ENGINE NUMBER), THE OPERATING LICENCE WILL BE SUMMARILY WITHDRAWN USING THE PROVISIONS OF SECTION 79 OF THE NATIONAL LAND TRANSPORT ACT (ACT NO.5 OF 2009). IN SUCH CASES, THE OPERATOR WILL HAVE TO SURRENDER BOTH ORIGINAL OPERATING LICENCES AS WELL AS DISTINGUISHING MARKS RELATING TO THE SERVICE. OP.8246975. (2) G.A.B.S. (PTY) LTD ID NO 920123407. (3) DISTRICT: GANYESA. POSTAL ADDRESS: P.O. BOX 1795, CAPE TOWN, 8000. (4) NEW APPLICATION. (5) 1 X 91 PASSENGERS. (6) THE CONVEYANCE OF OTHER. (7) AUTHORITY: BUS ROUTES: ******** PASSENGERS AND THEIR PERSONAL EFFECTS, LUGGAGE AND PARCELS WITHIN THE MAGISTERIAL DISTRICTS OF THE CAPE, WYNBERG, BELLVILLE, SIMONSTOWN, GOODWOOD AND KUILSRIVER AND PASSENGERS AND THEIR PERSONAL EFFECTS, LUGGAGE AND PARCELS OVER THE FOLLOWING ROUTES CITY - BLOUBERG - MELKBOSSTRAND - FROM RIEBEECK STREET, ADDERLEY STREET, HEERENGRACHT, HERTZOG BOULEVARD, PIROW STREET, NATIONAL ROAD, MARINE DRIVE, PAARDEN ISLAND ROAD, CARLISLE STREET, NEPTUNE STREET, SERVICE ROAD, SECTION STREET, KOEBERG ROAD TO KILLARNEY, THEN BLOUBERG MAIN ROAD, OTTO DU PLESSIS DRIVE, SIR DAVID BAIRD DRIVE, BLOUBERG, THEN ALONG SIR BAIRD DRIVE, OTTO DU PLESSIS DRIVE, 11TH AVENUE (MELKBOSSTRAND), MOSTERT STREET, TO TERMINUS ΤN 6TH AVENUE: RETURNING VIA 6TH AVENUE, OTTO DU PLESSIS DRIVE, THEN SAME ROUTE AS FAR AS HEERENGRACHT, HANS STRIJDOM AVENUE, LONG STREET TO RIEBEECK STREET. SCOTTSDENE (KRAAIFONTEIN) - HOCROFT FARM - DURBANVILLE

FROM SCOTTSDENE (KRAAIFONTEIN) ALONG THE OLD PAARL ROAD LEFT INTO AND ALONG THE FISANTEKRAAL - AGTER PAARL ROAD THEN LEFT INTO AND ALONG THE MALMESBURY - DURBANVILLE ROAD TO A TERMINAL POINT IN DURBANVILLE. RETURN VIA THE SAME ROUTE. BELLVILLE STATION - KRAAIFONTEIN - SCOTTSDENE AND DE NOVO FROM BLANCKENBERG STREET AND/OR CHARL MALAN STREET ALONG RAILWAY STREET, WILSHAMER STREET, CHARL MALAN STREET, DURBAN STREET, VOORTREKKER ROAD, OLD PAARL ROAD, AS FAR AS DE NOVO - RETURNING VIA OLD PAARL ROAD, VOORTREKKER ROAD, DURBAN STREET, RAILWAY STREET, BLANCKENBERG STREET AND WILSHAMMER STREET TO CHARL MALAN STREET. BELLVILLE STATION - BLACKHEATH - LAYMORE FARM FROM BELLVILLE STATION, VIA SOUTH STREET, BLANCKENBERG STREET, WILSHAMMER STREET, CHARL MALAN STREET, VOORTREKKER ROAD, STRAND ROAD, STATION ROAD TO KUILS RIVER STATION, RETURNING TO STRAND ROAD AND CONTINUING AS FAR AS: A. JUNCTION OF WIMBLEDON ROAD, THEN ALONG WIMBLEDON ROAD TO B.M.C. MOTOR COMPANY WORKS, RETURNING VIA SAME ROUTE TO BELLVILLE STATION. B. LAYMORE FARM, RETURNING VIA SAME ROUTE TO BELLVILLE STATION. EERSTE RIVER - KLEINVLEI FROM EERSTE RIVER STATION VIA THE STRAND ROAD THEN ALONG KLEINVLEI STREET AND KEEROM STREET TO A POINT AT THE END OF THE EXISTING KEEROM STREET NEAR ITS INTERSECTION WITH PROTEA AVENUE. RETURN VIA THE SAME ROUTE TO EERSTE RIVER STATION. MOWBRAY - CALTEX REFINERY - POTSDAM ******************************* FROM MOWBRAY VIA DURBAN ROAD, KLIPFONTEIN ROAD, ATHLONE, KLIPFONTEIN ROAD, VANGUARD DRIVE, GUNNERS CIRCLE, VANGUARD DRIVE AND BOUNDARY ROAD AND MALMESBURY NATIONAL ROAD (N7), TO CALTEX (AFRICA) LIMITED REFINERY AND POTSDAM. KILLARNEY - NUCLEAR POWER STATION AT DUINEFONTEIN FROM THE CAMBRIDGE HOTEL, MILNERTON VIA KOEBERG ROAD TO KILLARNEY THEN VIA BLOUBERG MAIN ROAD, OTTO DU PLESSIS DRIVE, SIR DAVID BAIRD DRIVE, BLOUBERG THEN ALONG SIR DAVID BAIRD DRIVE, OTTO DU PLESSIS DRIVE, 11TH AVENUE (MELKBOSSTRAND) MOSTERT STREET AS FAR AS MELKBOSSTRAND TERMINUS IN 6TH AVENUE THEN ALONG THE DUINEFONTEIN ROAD AS FAR AS THE NUCLEAR POWER STATION AT DUINEFONTEIN. RETURN VIA THE SAME ROUTE. HANOVER PARK - FIRGROVE (DIRECT) ****** FROM FIRGROVE STATION ROAD, INTO VOORTREKKER ROAD PASS FAURE STATION, LEFT INTO THE STELLENBOSCH NATIONAL ROAD, RIGHT INTO OLD STRAND ROAD, LEFT INTO THE KUILS RIVER NATIONAL ROAD, RIGHT INTO THE SWARTKLIP ROAD, OVER THE RAILWAY CROSSING TO CROSSROADS AT PHILIPPI. ALONG LANSDOWNE ROAD INTO HANOVER PARK AVENUE, SURRAN ROAD, STONELANDS ROAD, LONSTON ROAD, TO A

TERMINAL POINT IN LANSPORT ROAD, HANOVER PARK TERMINUS. RETURN VIA THE SAME ROUTE. FIRGROVE - HANOVER PARK (VIA COAST ROAD) ***** FROM FIRGROVE STATION VIA OLD STRAND ROAD LEFT INTO AND ALONG STELLENBOSCH ROAD OVER NATIONAL ROAD (N2) BRIDGE INTO THE COASTAL ROAD (BADEN POWELL DRIVE) RIGHT INTO AND ALONG SWARTKLIP ROAD LEFT INTO LANSDOWNE ROAD RIGHT INTO HEIN ROAD LEFT INTO LANSDOWNE ROAD AS FAR AS HANOVER PARK TERMINUS. RETURN VIA THE SAME ROUTE. DASSENBERG - KILLARNEY FROM DASSENBERG - SIDING AND CHATSWORTH ALONG THE LOCAL ROAD TO ITS INTERSECTION WITH CAPE TOWN/MALMESBURY NATIONAL ROAD (N7) ALONG THE NATIONAL ROAD TO ITS INTERSECTION WITHIN THE ROAD LEADING TO POTSDAM. THROUGH POTSDAM TO AN INTERCHANGE POINT AT KILLARNEY. RETURN VIA SAME ROUTE. KILLARNEY - HANOVER PARK FROM KILLARNEY VIA KOEBERG ROAD, PLATTERKLOOF ROAD, MALMESBURY NATIONAL ROAD (N7), VANGUARD DRIVE, HEIN ROAD AND LANSDOWNE ROAD TO HANOVER PARK TERMINUS. RETURN VIA SAME ROUTE. DASSENBERG SIDING - CAPE TOWN VIA NATIONAL ROAD FROM DASSENBERG SIDING VIA CHATSWORTH AND GROENRIVIER ONTO AND ALONG THE NATIONAL ROAD (N7), KOEBERG ROAD, VOORTREKKER ROAD, ALBERT ROAD, RUSSEL STREET, SIR LOWRY ROAD, PIROW STREET OVER PIROW BRIDGE TO TERMINAL POINT ON THE CAPE TOWN GOLDEN ACRE. RETURN VIA THE SAME ROUTE, SUBJECT TO THE CONDITION THAT ON THE FORWARD JOURNEY TO CAPE TOWN NO PASSENGERS BE PICKED UP ALONG THE NATIONAL ROAD (N7) AND ON THE RETURN JOURNEY FROM CAPE TOWN NO PASSENGERS BE SET DOWN ALONG THE NATIONAL ROAD (N7). MALMESBURY ROUTE DESCRIPTION: A) MALMESBURY VIA ABBOTSDALE/KILLARNEY - CAPE TOWN DEPART MALMESBURY TERMINUS IN ZAMIA STREET, LEFT JAKARANDA, LEFT UNKNOWN STREET, LEFT IRIS, RIGHT GARDENIA, RIGHT HANEKOM, LEFT LEEUBEKKIE, LEFT HIVICUS, RIGHT GARDENIA, LEFT FRAISIA, LEFT ACRELAAN, RIGHT JAKARANDA, RIGHT ACACIA, LEFT DISIA, RIGHT ABBOTSDALE ROAD, LEFT N7, RIGHT POTSDAM, KOEBERG ROAD, (VIA KILLARNEY) KOEBERG ROAD, RIGHT VOORTREKKER ROAD, RIGHT AROUND SALT RIVER TRAFFIC CIRCLE INTO ALBERT ROAD, NEWMARKET ROAD, STRAND STREET EXT., LEFT BUITEKANT STREET TO CAPE TOWN, GOLDEN ACRE. B) CAPE TOWN - MALOMESBURY VIA KILLARNEY/ABBOTSDALE DEPART FROM CAPE GOLDEN ACRE, TO BUITEKANT STREET RIGHT STRAND STREET EXT, NEWMARKET ROAD, ALBERT ROAD, INTO SALT RIVER TRAFFIC CIRCLE ARUND LEFT VOORTREKKER ROAD, LEFT KOEBERG ROAD (VIA KILLARNEY) KOEBERG ROAD, POTSDAM, LEFT N7 RIGHT ABBOTDALE ROAD, LEFT DISIA, RIGHT ACACIA, LEFT JAKARANDA, LEFT ACRELAAN RIGHT FRAISIA RIGHT GARDENIA LEFT HIVICUS, RIGHT LEEUBEKKIE RIGHT HANEKOM LEFT GARDENIA, LEFT IRIS, RIGHT UNKNOWN STREET, RIGHT JAKARANDA, RIGHT ZAMIA STREET, TO MALMESBURY TERM. C) CAPE TOWN - WESBANK (MALMESBURY) VIA KILLARNEY/ABBOTSDALE

DEPART FROM CAPE TOWN TO BUITEKANT STREET RIGHT, RIGHT STRAND STREET EXT., NEWMARKET ROAD, ALBERT ROAD, INTO SALT RIVER TRAFFIC CIRCLE AROUND LEFT VOORTREKKER ROAD, LEFT KOEBERG (VIA KILLARNEY) KOEBERG ROAD, POTSDAM, LEFT N7 RIGHT ABBOTSDALE ROAD, LEFT DISIA, RIGHT ACACIA, LEFT JAKARANDA, LEFT ACRELAAN, RIGHT FRAISIA, RIGHT GARDENIA, LEFT HIVICUS, RIGHT LEEUBEKKIE, RIGHT HANEKOM, LEFT GARDENIA, LEFT IRIS, RIGHT UNKNOWN STREET, RIGHT JAKARANDA, RIGHT ZAMIA STREET, IN VIA MALMESBURY TERM VIA IRIS ROAD, ALPHA, RIGHT MYRTLE ROAD, RIGHT THEN WESTBANK PARKING AREA. D) WESBANK (MALMESBURY) - CAPE TOWN VIA ABBOTSDALE/KILLARNEY DEPART FROM WESBANK PARKING AREA, THEN LEFT MYRTLE ROAD, RIGHT ALPHA, IRIS ROAD VIA MALMESBURY TERMINUS IN ZAMIA STREET, LEFT JAKARANDA, LEFT UNKNOWN STREET, LEFT IRIS, RIGHT GARDENIA, RIGHT HANEKOM, LEFT LEEUBEKKIE, LEFT HIVICUS, RIGHT GARDENIA, LEFT FRAISIA, LEFT ACRELAAN, RIGHT JAKARANDA, RIGHT ACACIA, LEFT DISIA, RIGHT ABBOTSDALE ROAD, LEFT N7, RIGHT POTSDAM, KOEBERG ROAD, (VIA KILLLARNEY) KOEBERG ROAD, RIGHT VOORTREKKER ROAD, RIGHT AROUND SALT RIVER TRAFFIC CIRCLE INTO ALBERT ROAD, NEWMARKET ROAD, STRAND STREET EXT., LEFT BUITEKANT STREET TO CAPE TOWN GOLDEN ACRE. E) MALMESBURY - A.D.E. VIA ABBOTSDALE/KALBASKRAAL/ATLANTIS IND DEPART MALMESBURY TERMINUS IN ZAMIA STREET, LEFT JAKARANDA, LEFT UNKNOWN STREET, LEFT IRIS, RIGHT GARDENIA, RIGHT HANEKOM, LEFT LEEUBEKKIE, LEFT HIVICUS, RIGHT GARDENIA, LEFT FRAISIA, LEFT ACRELAAN, RIGHT JAKARANDA, RIGHT ACACIA, LEFT DISIA, RIGHT ABBOTSDALE ROAD, LEFT N7, LEFT INTO KALBASKRAAL ROAD, THEN RETURN VIA KALBASKRAAL ROAD TOWARDS N7, THEN TURN LEFT ONTO N7, RIGHT KLEIN DASSENBERG DRIVE, RIGHT MELKBOS (ATLANTIS IND), LEFT CHRISTOPHER STARKE, THEN ACROSS CHAREL UYS INTO CHRISTOPHER STARKE, LEFT JOHN VAN NIEKERK, THEN OVER CHAREL UYS INTO JOHAN VAN NIEKERK, THEN RIGHT NEIL HARE, RIGHT CHARLES PIERS, RIGHT VIA WILLIAM GOURLAY TO A.D.E. F) A.D.E. MALMESBURY VIA ATLANTIS IND/KALBASKRAAL/ABBOTSDALE DEPART FROM A.D.E. TO GOURLAY WILLIAM VIA LEFT CHARLES PIERS, LEFT NEIL HARE, THEN LEFT JOHN VAN NIEKERK, INTO CHAREL UYS, THEN OVER JOHAN VAN NIEKERK, CHRISTOPHER STARKE, INTO CHAREL UYS, THEN CHRISTOPHER STARKE, RIGHT (ATLANTIS IND) MELKBOS LEFT KLEIN DASSENBERG DRIVE, LEFT N7 ONTO TURN RIGHT N7 RIGHT TOWARDS KALBASKRAAL ROAD, VIA THEN RETURN RIGHT ABBOTSDALE ROAD, LEFT DISIA, RIGHT ACACIA, LEFT JAKARANDA, LEFT ACRELAAN, RIGHT FRAISIA, RIGHT GARDENIA, LEFT HIVICUS, RIGHT LEEUBEKKIE RIGHT HANEKOM, LEFT GARDENIA, LEFT IRIS, RIGHT UNKNOWN STREET, JAKARANDA, RIGHT ZAMIA STREET, TO MALMESBURY TERM. G) MALMESBURY VIA ABBOTSDALE/KALBASKRAAL/KILLARNEY - CAPE TOWN DEPART MALMESBURY TERMINUS IN ZAMIA STREET, LEFT JAKARANDA, LEFT UNKNOWN STREET, LEFT IRIS, RIGHT GARDENIA, RIGHT HANEKOM, GARDENIA, RIGHT HANEKOM. LEFT LEEUBEKKIE, LEFT HIVICUS, RIGHT GARDENIA, LEFT FRAISIA, LEFT ACRELAAN, RIGHT JAKARANDA, RIGHT ACACIA, LEFT DISIA, RIGHT ABBOTSDALE ROAD, LEFT Ν7, RIGHT POTSDAM, KOEBERG ROAD, (VIA KILLARNEY) KOEBERG ROAD, RIGHT

VOORTREKKER ROAD, RIGHT AROUND SALT RIVER TRAFFIC CIRCLE INTO ALBERT ROAD. NEWMARKET ROAD, STRAND STREET EXT., LEFT BUITEKANT STREET TO CAPE TOWN GOLDEN ACRE. H) CAPE TOWN - MALMESBURY VIA KILLARNEY / KALBASKRAAL / ABBOTSDALE DEPART FROM CAPE TOWN GOLDEN ACRE TO BUITEKANT STREET, RIGHT STRAND STREET. EXT NEWMARKET ROAD, ALBERT ROAD, INTO SALT RIVER TRAFFIC CIRCLE AROUND LEFT VOORTREKKER ROAD, LEFT KOEBERG ROAD, (VIA KILLARNEY) KOEBERG ROAD, POTSDAM LEFT N7 RIGHT ABBOTSDALE ROAD, LEFT DISIA LEFT JARKANDA, RIGHT ACRELAAN, RIGHT FRAISIA, RIGHT GARDENIA LEFT HIVICUS, RIGHT LEEUBEKKIE, RIGHT HANEKOM, LEFT GARDENIA, LEFT IRIS RIGHT UNKNOWN STREET, RIGHT JAKARANDA, RIGHT ZAMIA STREET, TO MALMESBURY TERM. I) MALMESBURY - PHILIDELHIA DEPART MALMESBURY TERMINUS VIA MALMESBURY MAIN ROAD, LEFT OLD MAMRE/DARLING ROAD, LEFT PHILAPDELPHIA ROAD TO PHILADELPHIA TERMINUS. J) PHILADELPHIA - MALMESBURY DEPART FROM RIGHT PHILAPDELPHIA ROAD TO PHILADELPHIA TERMINUS, RIGHT OLD MAMRE/DARLING ROAD, MALMESBURY TERMINUS VIA MALMESBURY MAIN ROAD. K) MALMESBURY - DASSENBERG VIA ABBOTSDALE/KALBASKRAAL DEPART MALMESBURY TERMINUS IN ZAMIA STREET, LEFT JAKARANDA, LEFT UNKNOWN STREET, LEFT IRIS, RIGHT GARDENIA, RIGHT HANEKOM, LEFT LEEUBEKKIE, LEFT HIVICUS, RIGHT GARDENIA, LEFT FRAISIA, LEFT ACRELAAN, RIGHT JAKARANDA, RIGHT ACACIA, LEFT DISIA, RIGHT ABBOTSDALE ROAD, RIGHT N7 LEFT DASSENBERG MAIN ROAD TO DASSENBERG TERMINUS L) DASSENBERG - MALMESBURY ***** DEPART FROM DASSENBERG TERM TO DASSEBERG MAIN ROAD, RIGHT DARLING ROAD/OLD MAMRE INTO MALMESBURY ROAD, VIA MALMESBURY. M) MALMESBURY - DASSENBERG DEPART MALMESBURY TERMINUS VIA MALMESBURY ROAD LEFT INTO OLD MAMRE/DARLING ROAD, LEFT DASSENBERG MAIN ROAD TO DASSENBERG TERMINUS. N) CHATSWORTH VIA DASSENBERG - MALMESBURY DEPART CHATSWORTH TERMINUS IN QUEENS ROAD, LEFT HUDSONSEN ROAD, RIGHT 1ST AVENUE, LEFT MALMESBURY ROAD, RIGHT LINKS, RIGHT MOUNTVIEW ROAD, RIGHT 2ND AVENUE, LEFT ABBOT STREET, RIGHT 5TH AVENUE INTO CHATSWORTH MAIN ROAD, TTTT DASSENBERG MAIN ROAD, LEFT N7, VIA MALMESBURY ROAD TO MALMESBURY TERMINUS. O) MALMESBURY - CHATSWORTH VIA DASSENBERG DEPART FROM MALMESBURY TERMINUS TO MALMESBURY ROAD VIA N7 RIGHT DASSENBERG MAIN ROAD, RIGHT CHARTWORTH MAIN ROAD, INTO 5TH AVENUE, LEFT ABBOT STREET, RIGHT 2ND AVENUE LEFT MOUNTVIEW ROAD LEFT LINKS, LEFT MALMESBURY ROAD,

RIGHT 1ST AVENUE, LEFT HUDSONSEN ROAD, RIGHT QUEENS ROAD, IN CHATWORTH TERM. P) DARLING - MALMESBURY ***** DEPART DARLING TERMINUS IN 17TH AVENUE, LEFT DURBAN ROAD, LEFT CALEDON, RIGHT CHURCH STREET, LEFT INTO OLD MAMRE/DARLING STREET, LEFT MALMESBURY ROAD TO TERMINUS. Q) MALMESBURY - DARLING DEPART FROM TERMINUS TO MALMESBURY RIGHT DARLING/OLD MAMRE INTO RIGHT CHURCH STREET LEFT CALEDON, RIGHT DURBAN ROAD, RIGHT 17TH AVENUE DARLING TERMINUS. MALMESBURY - CAPE TOWN NOT MORE THAN 15 RESIDENTS OF MALMESBURY AND KALBASKRAAL AND RESIDENTS OF MALMESBURY, ABBOTSDALE, KALBASKRAAL AND VAN SCHOORSDRIF - EMPLOYED OR AT SCHOOL IN CAPE TOWN AND VICINITY - BETWEEN WESBANK, MALMESBURY AND THE STATION DECK, CAPE TOWN VIA - THE SAME ROUTE. ABBOTSDALE - CAPE TOWN FROM MALMESBURY ALONG NATIONAL ROAD, AS FAR AS ROAD LEADING TO ABBOTSDALE. THEN THROUGH ABBOTSDALE AND KALBASKRAAL BACK INTO AND ALONG THE NATIONAL ROAD, TYGERVALLEY ROAD, KOEBERG ROAD, THROUGH MILNERTON AND BROOKLYN INTO MAITLAND THEN VIA VOORTREKKER ROAD, ALBERT ROAD, RUSSEL STREET, SIR LOWRY ROAD AND PIROW STREET, TO TERMINAL POINT ON THE CAPE TOWN STATION DECK. RETURNING VIA THE SAME ROUTE AS FAR AS THE TERMINAL POINT IN ABBOTSDALE, THEN BACK ONTO AND ALONG THE OLD CAPE TOWN/MALMESBURY ROAD INTO MALMESBURY. PHILADELPHIA - CAPE TOWN FROM MALMESBURY ALONG THE OLD MALMESBURY/CAPE TOWN ROAD AS FAR AS THE ROAD LEADING INTO ABBOTSDALE - RETURNING TO MALMESBURY VIA THE SAME ROUTE AND THEN VIA NATIONAL ROAD, THROUGH PHILADELPHIA TO VAN SCHOORSDRIFT, THEN VIA STEELWATER AND KALKFONTEIN, BACK ONTO AND ALONG THE NATIONAL ROAD AND KOEBERG ROAD, THROUGH MILNERTON INTO MAITLAND, THEN VIA VOORTREKKER ROAD, ALBERT ROAD, RUSSEL STREET, SIR LOWRY ROAD AND PIROW STREET TO TERMINAL POINT ON THE CAPE TOWN STATION DECK. RETURNING VIA THE SAME ROUTE AS FAR AS THE TERMINAL POINT IN ABBOTSDALE THEN BACK ONTO AND ALONG THE NATIONAL ROAD INTO MALMESBURY. KALBASKRAAL - CAPE TOWN ***** FROM MALMESBURY ALONG OLD MALMESBURY/CAPE TOWN ROAD INTO ABBOTSDALE THEN RETURNING TO AND ALONG SAME ROAD THROUGH KALBASKRAAL ONTO AND ALONG THE NATIONAL ROAD, TIGERVALLEY ROAD AND KOEBERG ROAD, THROUGH MILNERTON INTO MAITLAND THEN VIA VOORTREKKER ROAD, ALBERT ROAD, RUSSEL STREET, SIR LOWRY ROAD, PIROW STREET TO TERMINAL POINT ON THE CAPE TOWN STATION DECK. RETURNING VIA THE SAME ROUTE. MALMESBURY - CAPE TOWN (NATIONAL ROAD) ***** FROM MALMESBURY ALONG NATIONAL ROAD AND KOEBERG ROAD, THROUGH MILNERTON INTO MAITLAND THEN VIA VOORTREKKER ROAD, ALBERT ROAD, RUSSEL STREET, SIR LOWRY ROAD, PIROW STREET TO TERMINAL POINT ON THE CAPE TOWN STATION DECK.

```
RETURN VIA THE SAME ROUTE.
```

No. 35418 535

MAMRE - CAPE TOWN (VIA PELLA) -FROM MAMRE VIA MAMRE LOCAL ROAD, DARLING ROAD AND MISSION ROAD TO PELLA, BACK ONTO AND ALONG THE DARLING ROAD AND CAPE TOWN/MALMESBURY NATIONAL ROAD, ALONG NATIONAL ROAD AND KOEBERG ROAD THROUGH POTSDAM, KILLARNEY, MILNERTON AND BROOKLYN ONTO VOORTREKKER ROAD, NEWMARKET STREET, RUSSEL STREET, SIR LOWRY ROAD, PIROW STREET, OVER PIROW BRIDGE TO TERMINAL POINT ON CAPE TOWN STATION DECK. RETURN VIA THE SAME ROUTE. MAMRE - CAPE TOWN VIA PELLA, PAARL/CAPE TOWN AND MALMESBURY/CAPE TOWN NATIONAL ROAD: ** FROM MAMRE VIA LOCAL ROAD, DARLING ROAD AND MISSION ROAD INTO PELLA, THEN VIA DARLING ROAD, MALMESBURY/CAPE TOWN NATIONAL ROAD, PAARL/CAPE TOWN NATIONAL ROAD, KOEBERG ROAD, VOORTREKKER ROAD, ALBERT ROAD, NEWMARKET STREET, RUSSEL STREET, SIR LOWRY ROAD, PIROW STREET OVER PIROW BRIDGE TO CAPE TOWN STATION DECK. RETURN VIA THE SAME ROUTE. MAMRE - CAPE TOWN (VIA MELKBOSSTRAND) FROM MAMRE VIA MAMRE LOCAL ROAD AND DARLING ROAD TO ITS INTERSECTION WITH CAPE TOWN/DARLING ROAD, ALONG MELKBOSSTRAND/DARLING ROAD TO MELKBOSSTRAND, THEN ALONG THE COAST ROAD TO BLOUBERGSTRAND, THEN VIA KILLARNEY, MILNERTON AND BROOKLYN ONTO VOORTREKKER ROAD AT MAITLAND, CONTINUING ALONG VOORTREKKER ROAD, ALBERT ROAD, NEWMARKET STREET, RUSSEL STREET, SIR LOWRY ROAD, PIROW STREET OVER PIROW BRIDGE TO TERMINAL POINT ON THE CAPE TOWN STATION DECK. RETURN VIA THE SAME ROUTE. MAMRE - CAPE TOWN (VIA DASSENBERG, CHATSWORTH AND ADDERLEY ROAD) FROM MAMRE VIA SAXONWORLD, CHATSWORTH AND DASSENBERG ONTO NATIONAL ROAD, THEN VIA PHILADELPHIA, ADDERLEY ROAD, DURBANVILLE, BELLVILLE, VOORTREKKER ROAD, ALBERT ROAD, NEWMARKET STREET, RUSSEL STREET, SIR LOWRY ROAD, PIROW STREET OVER PIROW BRIDGE TO TERMINAL POINT ON THE CAPE TOWN STATION DECK. RETURN VIA THE SAME ROUTE. DARLING - MAMRE - CAPE TOWN (VIA PAARDEN EILAND) ***** FROM TERMINAL POINT AT THE ENTRANCE TO THE TOWNSHIP AT DARLING, THROUGH MAMRE ALONG DARLING ROAD TO ITS JUNCTION WITH THE MALMESBURY/CAPE TOWN NATIONAL ROAD, THEN VIA POTSDAM, KILLARNEY, MILNERTON, KOEBERG ROAD, WYATT STREET (PAARDEN EILAND) SECTION STREET, MARINE DRIVE, TABLE BAY BOULEVARD (WOODSTOCK), LOWER CHURCH STREET, NEW MARKET STREET, RUSSEL STREET, SIR LOWRY ROAD, PIROW STREET, PIROW BRIDGE TO TERMINAL POINT ON CAPE TOWN STATION DECK. RETURN VIA THE SAME ROUTE. NYANGA/GUGULETU TO CALTEX REFINERY/POTSDAM FROM NYANGA TERMINUS VIA GUGULETU AND ROADS NY6 AND NY1 TO KLIPFONTEIN ROAD THEN VIA: (A) VANGUARD DRIVE (AND LANGA) AND GUNNERS CIRCLE; AND/OR (B) NYANGA WEST ROAD, BOUNDARY ROAD, VANGUARD DRIVE, MALMESBURY NATIONAL ROAD TO CALTEX (AFRICA) LIMITED REFINERY AND POTSDAM AND RETURN VIA THE SAME ROUTE. MFULENI TO KUILS RIVER STATION VIA BLACKHEATH STATION: ROUTE A:- FROM MFULENI TOWNSHIP VIA UNNAMED ACCESS ROAD. FROM TOWNSHIP, UNNAMED ROAD, UNNAMED ROAD, UNNAMED ROAD, UNNAMED ROAD, UNNAMED ROAD, UNNAMED ROAD, MAIN ROAD, CAMPAGNE STREET, FABRIEK STREET, UNNAMED ROAD,

SAMMY ROAD, STATION ROAD. RETURN VIA THE SAME ROUTE. ROUTE B - MFULENI TO KUILS RIVER STATION VIA NOOIENSFONTEIN ROAD - FROM MFULENI TOWNSHIPS VIA UNNAMED ROAD. FROM TOWNSHIPS, UNNAMED ROAD, NOOIENSFONTEIN ROAD, RAILWAY BRIDGE, DE KUILERN STREET, MURRAY STREET, UNNAMED ROAD, SAMMY ROAD, STATION ROAD. RETURN VIA THE SAME ROUTE. ROUTE C: - MFULENI - NYANGA AND GUGULETU - FROM MFULENI VIA UNNAMED ROAD, THEN ALONG OLD STRAND - CAPE TOWN ROAD TO ITS JUNCTION WITH NATIONAL ROAD N2 AT SWARTKLIP JUNCTION. THEN VIA NATIONAL ROAD N2 AS FAR AS BORCHARDS QUARRY ROAD. THEN ALONG BORCHARDS QUARRY ROAD, NY108, OWEN DRIVE, MILLERS STREET, ZWELITSHA DRIVE, SITHANDATU AVENUE, TERMINUS STREET, NY78, NY1, NY109 TO TERMINUS AT HEIDEVELD STATION. RETURN JOURNEY VIA THE SAME ROUTE. ROUTE D - MFULENI - FAURE - FROM MFULENI VIA UNNAMED ROAD THEN ALONG OLD CAPE TOWN - STRAND ROAD AS FAR AS FAURE. RETURN VIA THE SAME ROUTE. KHAYELITSHA - SOMERSET WEST FROM KHAYELITSHA BUS TERMINUS VIA KHAYELITSHA, LINK ROAD TO SITE C (SITE SERVICE CAMP), THROUGH SITE C TO SWARTKLIP ROAD, RIGHT ONTO KUILS RIVER FREEWAY, ONTO N2 TOWARDS SOMERSET WEST, LEFT R44, RIGHT MAIN ROAD, RIGHT CHURCH STREET TO SOMERSET WEST BUS TERMINUS. RETURN OVER THE REVERSE OF THE ABOUT ROUTE. ATLANTIS ****** A) ATLANTIS - SAXONSEA (INTERNAL) FROM C/O STARKE AND C. UYS VIA C UYS, KERRIA STREET, GARDENIA STREET, OVER CHAREL UYS STREET INTO GARDENIA STREET, GROSVENORE, PALMER, MEERMIN, REYGERSDAL, CHAREL UYS, SAMPSON RIGHT AROUND WESFLEUR, ANNA LANE VIA GROSVENOR TO SAXONSEA TERMINUS AND RETURN. B) ATLANTIS - CNR HEIN AND KLIPFONTEIN ROAD, CAPE TOWN METROPOLITAN AREA ** DEPART SAXONSEA TERMINUS, GROSVENOR, ANNA LANE, BRUTUS, CHAREL UYS, REYGERSDAL, MEERMIN, PALMER AVENUE, GROSVENOR INTO GARDENIA, KERRIA, CHAREL UYS, DASSENBERG DRIVE, WESTCOAST ROAD, BLAAUWBERG (VIA TABLE VIEW SHOPPING CENTRE), KOEBERG ROAD, (VIA KILLARNEY TERMINUS), MONTAGUE DRIVE, BOSMANDAM ROAD, N7, VANGUARD DRIVE, KLIPFONTEIN ROAD, HEINS ROAD, LANSDOWNE ROAD, OTTERY ROAD, LONEDOWN ROAD, STONELANDS ROADS, SURREN ROAD, HANOVER PARK TERMINUS AND RETURN. C) ATLANTIS (WESFLEUR) - MAMRE AND RETURN FROM A.D.E. VIA WILLIAM GOURLAY, CHARLES PIERS, NIEL HARE ROAD, JOHN VAN NIEKERK STREET, CHAREL UYS DRIVE, CHRISTOPHER STARKE, CHAREL UYS DRIVE, OLD MAMRE/DARLING ROAD, MAMRE MAIN ROAD, AROUND TRAFFIC CIRCLE, ENON ROAD, PARADISE ROAD, SILVERSTREAM ROAD, TO CNR. OLD MAMRE/DARLING ROAD AND RETURN. D) ATLANTIS (WESFLEUR) - MALMESBURY AND RETURN FROM A.D.E. VIA WILLIAM GOURLAY, CHARLES PIERS, NIEL HARE ROAD, JOHN VAN NIEKERK STREET, CHAREL UYS, JOHAN VAN NIEKERK STREET, CHRISTOPHER STARKE,

CHAREL UYS, MELKBOS STREET (ATLANTIS INDUSTRIA), KLEIN DASSENBERG DRIVE, Ν7 TOWARDS KALBASKRAAL ROAD, ONTO KALBASKRAAL ROAD, N7, ABBOTSDALE ROAD, DISIA STREET, ACACIA STREET, JAKARANDA STREET, ACRELAAN, FRAISIA STREET, GARDENIA STREET, HIVICUS STREET, LEEUBEKKIE STREET, HANEKOM STREET, GARDENIA STREET, IRIS STREET, JAKARANDA STREET, ZAMIA STRAAT, MALMESBURY TERMINUS AND RETURN. TO AND FROM MITCHELLS PLAIN A) MITCHELLS PLAIN - NYANGA STATION FROM THE TERMINUS IN MITCHELLS PLAIN (TOWN CENTRE), EISLEBEN ROAD OR WELTEVREDEN ROAD, LANSDOWNE ROAD, DUINEFONTEIN ROAD, NYANGA STATION AND RETURN. B) MITCHELLS PLAIN - MANNENBERG TERMINUS MITCHELLS PLAIN TERMINUS (TOWN CENTRE), EISLEBEN ROAD OR WELTEVREDEN ROAD, LANSDOWNE ROAD, VYGEKRAAL STREET, MANENBERG TERMINUS AND RETURN. C) MITCHELLS PLAIN - BLUE WATERS HOLIDAY RESORT FROM TERMINUS IN MITCHELLS PLAIN (TOWN CENTRE), VIA SWARTKLIP ROAD TO THE MUNICIPAL OFFICE IN BLUE WATERS HOLIDAY RESORT AND RETURN. D) MITCHELLS PLAIN - SWARTKLIP INDUSTRIA ***** FROM TERMINUS IN MITCHELLS PLAIN (TOWN CENTRE) VIA MORGENSTER TO THE TERMINUS AT SWARTKLIP INDUSTRIA AREA AND RETURN. E) MITCHELLS PLAIN - CROSSROADS ***** FROM TERMINUS IN MITCHELLS PLAIN (TOWN CENTRE) VIA EISLEBEN ROAD TO TERMINUS IN CROSSROADS AND RETURN. F) MITCHELLS PLAIN TERMINUS - MITCHELLS PLAIN RAILWAY STATION BETWEEN TERMINUS IN MITCHELLS PLAIN (TOWN CENTRE) AND THE RAILWAY STATION IN MITCHELLS PLAIN AND RETURN. G) MITCHELLS PLAIN INTERNAL ROUTE LENTEGEUR STATION BUS TERMINUS, LAVENDER ROAD, MERRYDALE ROAD, SNAPDRAGON ROAD, EISLEBEN ROAD, EROS WAY, MITCHELL AVENUE, MORGENSTER ROAD, WESTGATE MALL, MORGENSTER ROAD, DAGBREEK STREET, PARK ROAD, THE CEDARS, WELTEVREDEN, SPINE ROAD, CARAVELLE ROAD, MERRYDALE ROAD, SPINE ROAD, KATDORING STREET 6TH AVENUE 7TH AVENUE, TOWN CENTRE TERMINUS AND RETURN. H) STRANDFONTEIN - BUCK ROAD TERMINUS FROM STRANDFONTEIN (SUBURB OF MITCHELLS PLAIN) VIA STRANDFONTEIN ROAD, FIFTH AVENUE TO BUCK ROAD TERMINUS AND RETURN. I) STRANDFONTEIN - HANOVER PARK TERMINUS FROM STRANDFONTEIN (SUBURB OF MITCHELLS PLAIN) VIA STRANDFONTEIN ROAD, WETTON CIRCLE, LANSDOWNE ROAD TO HANOVER PARK TERMINUS AND RETURN TO STRANDFONTEIN. J) STRANDFONTEIN - MUIZENBERG FROM STRANDFONTEIN (SUBURB OF MITCHELLS PLAIN) VIA BADEN POWELL DRIVE,

ROYAL ROAD, BEACH ROAD TO ATLANTIC ROAD TERMINUS, MUIZENBERG AND RETURN VTA THE SAME ROUTE. K) MITCHELLS PLAIN - ATHLONE INDUSTRIA ***** FROM MITCHELLS PLAIN (TOWN CENTRE) VIA WELTEVREDEN ROAD, LANSDOWNE ROAD, VANGUARD DRIVE, NEW TURFHALL ROAD, DAVID STREET, NOLL STREET, ANGELA STREET AND CLAUDE STREET TO ATHLONE INDUSTRIA AND RETURN VIA THE SAME ROUTE. THE FOLLOWING CONDITIONS ARE IMPOSED ON THIS OPERATING LICENCE IN RESPECT OF SCHEDULED BUS SERVICES. THE OPERATING LICENCE IS ISSUED FOR A PERIOD OF FIVE YEARS OR UNTIL THE CURRENT INTERIM CONTRACT IS REPLACED BY A NEGOTIATED CONTRACT (ENTERED INTO BETWEEN THE CITY OF CAPE TOWN AND THE GOLDEN ARROW BUS SERVICES) AS CONTEMPLATED IN SECTION 41 OF THE NATIONAL LAND TRANSPORT ACT (ACT 5 OF 2009), WHICHEVER OCCURS FIRST. WHERE THE INTERIM CONTRACT BETWEEN THE PROVINCIAL GOVERNMENT AND THE OPERATING LICENCE HOLDER (INCLUDING ALL ADDENDUMS TO THIS CONTRACT) IS TERMINATED, THE OPERATING LICENCE WILL BE CANCELLED SUMMARILY. WHERE THE INTERIM CONTRACT IS AMENDED SO AS TO CHANGE THE AUTHORITY CONVEYED BY THE OPERATING LICENCE, OR TO EXTEND THE DURATION OF THE CONTRACT, THE PROVINCIAL REGULATORY ENTITY MUST AMEND THE OPERATING LICENCE ACCORDINGLY. THE SERVICE TO WHICH THE OPERATING LICENCE RELATES MUST BE PROVIDED IN ACCORDANCE WITH THE VEHICLE OPERATOR AGREEMENT ENTERED INTO BETWEEN THE PROVINCIAL GOVERNMENT AND THE OPERATING LICENCE HOLDER. CHARTER SERVICE ******** 1. FROM POINTS WITHIN A RADIUS OF 20 KM FROM THE OPERATOR'S PLACE OF BUSINESS AT CHRISTOPHER STARK ROAD, ATLANTIS TO PLACES SITUATED WITHIN AN AREA WITH A RADIUS OF 240 KILOMETRES AND RETURN. 2.FROM POINTS WITHIN A RADIUS OF 67 KM FROM THE OPERATOR'S PLACE OF BUSINESS AT 103 BOFORS CIRCLE, EPPING INDUSTRIA TO PLACES SITUATED WITHIN AN AREA WITH A RADIUS OF 240 KILOMETRES AND RETURN. 3.FROM POINTS WITHIN THE MAGISTERIAL DISTRICTS OF BELLVILLE, CAPE TOWN, SIMONSTOWN, WYNBERG, GOODWOOD, KUILS RIVER AND BRACKENFELL TO PLACES SITUATED WITHIN AN AREA WITH A RADIUS OF 240 KILOMETRES AND RETURN 4. FROM POINTS WITHIN A RADIUS OF 20KM FROM MAMRE TO PLACES SITUATED WITHIN AN AREA WITH A RADIUS OF 240 KILOMETRES AND RETURN. CONVEYANCE BY TENDER OR CONTRACT: CONVEYANCE UNDERTAKEN AS AND WHEN REQUIRED - THE CONVEYANCE BY CONTRACT OR AGREEMENT WITH ANY INDUSTRIAL OR COMMERCIAL CONCERN ON THE FOLLOWING ROUTES: (A) WITHIN THE MAGISTERIAL DISTRICT OF THE CAPE, BELLVILLE, WYNBERG, GOODWOOD, KUILS RIVER AND SIMONSTOWN OF THE EMPLOYEES IN THE EMPLOY OF SUCH CONCERN BETWEEN RESIDENTIAL AREA AND PLACE OF EMPLOYMENT WITHIN THE MAGISTERIAL DISTRICTS OF THE CAPE, BELLVILLE, WYNBERG, GOODWOOD, KUILS RIVER AND SIMONSTOWN ALONG ANY EXISTING BUS ROUTE OPERATED BY THE HOLDER OR ALONG ANY COMBINATION OF SUCH ROUTES WITH A DEVIATION FROM OR TO POINTS SITUATED ON EXISTING BUS ROUTES TO OR FROM POINTS SITUATED WITHIN A RADIUS

OF 3 KM FROM SUCH ROUTES AND RETURN. TIMETABLE: AS AND WHEN REQUIRED. SCALE OF CHARGES: AS CONTRACTED (B) PERSONS ATTENDING SOCIAL FUNCTIONS OR OTHER PLACES OF AMUSEMENT OR SIGHTSEEING TOURS TO PLACES OF INTEREST OR ATTENDING PICNICS AND SPORTS. FROM ANY PLACE SITUATED NOT MORE THAN 2KM FROM ANY OTHER PLACE SITUATED NOT MORE THAN 2 KM FROM AN EXISTING AUTHORISED ROUTE OF THE HOLDER. (C) PERSONS ATTENDING HOSPITALS OR CLINICS FOR THE PURPOSE OF RECEIVING MEDICAL TREATMENT OR UNDERGOING MEDICAL EXAMINATIONS FROM ANY PLACE SITUATED NOT MORE THAN 2 KM FROM ANY EXISTING AUTHORISED ROUTE OR THE HOLDER TO HOSPITALS OR CLINICS SITUATED NOT MORE THAN 2KM FROM AN EXISTING AUTHORISED ROUTE OF THE HOLDER AND RETURN. GENERIC CONDITIONS IMPOSED ON THIS OPERATING LICENCE IN TERMS OF SECTION 57(5) OF THE NLTA 5/2009: A). THAT THE SERVICE AUTHORIZED BY THE OPERATING LICENCE IS PROVIDED WITH Α VEHICLE THAT IS AT ALL TIMES COMPLIANT WITH THE CONDITIONS OF THE NATTONAL. ROAD TRAFFIC ACT (93 OF 1996) AND THE NATIONAL LAND TRANSPORT ACT (ACT 5 OF 2009). B).THAT THE SERVICE AUTHORIZED BY THE OPERATING LICENCES IS AT ALL TIMES PROVIDED IN A MANNER THAT IS SAFE FOR PASSENGERS AND THAT PASSENGERS ARE ΑT ALL TIMES TREATED WITH RESPECT AND DIGNITY. C). THAT THE OPERATING LICENCE ONLY BE USED IN RESPECT OF THE VEHICLE SPECIFIED THEREIN. D).THE OPERATOR MUST ENSURE THAT THE DRIVER OF THE VEHICLE SPECIFIED IN THE OPERATING LICENCE IS PROPERLY LICENCED AND HOLD THE REQUIRED PROFESSIONAL DRIVING PERMIT (PRDP). E). THAT THE OPERATOR AND HIS OR HER AUTHORISED EMPLOYEES ALWAYS MAINTAIN GOOD RELATIONS WITH THE GOVERNMENT DEPARTMENTS. F). THE OPERATOR OR HIS OR HER AUTHORISED EMPLOYEES MAY NOT THREATEN OR INTIMIDATE ANY PERSON OR FELLOW OPERATORS. G).WHERE THE OPERATOR OR HIS OR HER AUTHORISED EMPLOYEES IS INVOLVED IN VIOLENT CONFRONTATIONS, THE OPERATING LICENCE WILL BE SUMMARILY CANCELLED USING THE PROVISIONS OF SECTION 79 OF THE NLTA. H).THE OPERATOR AND HIS OR HER AUTHORISED EMPLOYEES MAY NOT DISRUPT ANY GOVERNMENT MEETINGS. I).THE VEHICLE SPECIFIED IN THIS OPERATING LICENCE IS REGISTERED IN THE NAME OF THE OPERATING LICENCE HOLDER J).A DUPLICATE ORIGINAL OPERATING LICENCE MARKED "FOR THE FILE" HAS BEEN ISSUED FOR THE SAME VEHICLE. THE SERIAL NUMBER OF THIS FACE VALUE DOCUMENT IS 3440602. THIS DUPLICATE DOCUMENT MUST BE KEPT IN A SAFE PLACE BY THE OPERATOR (NOT IN THE VEHICLE) AND CANNOT BE USED TO PROVIDE ANY FORM OF PUBLIC TRANSPORT SERVICE. K.WHERE THE ORIGINAL OPERATING LICENCE "MARKED FOR THE VEHICLE" IS LOST OR DAMAGED, THE HOLDER MUST IMMEDIATELY APPLY FOR A DUPLICATE OPERATING LICENCE. THE DUPLICATE ORIGINAL OPERATING LICENCE MARKED "FOR THE FILE" MAY HOWEVER BE USED BY THE OPERATOR DURING COURT CASES TO SHOW THAT THE VEHICLE IS LINKED TO A VALID OPERATING LICENCE.

L).WHERE THE DUPLICATE ORIGINAL OPERATING LICENCE MARKED "FOR THE FILE" IS USED TO PROVIDE A PUBLIC TRANSPORT SERVICE WITH A VEHICLE NOT SPECIFIED THEREIN (DIFFERENT REGISTRATION, CHASSIS OR ENGINE NUMBER), THE OPERATING LICENCE WILL BE SUMMARILY WITHDRAWN USING THE PROVISIONS OF SECTION 79 OF THE NATIONAL LAND TRANSPORT ACT (ACT NO.5 OF 2009). IN SUCH CASES, THE OPERATOR WILL HAVE TO SURRENDER BOTH ORIGINAL OPERATING LICENCES AS WELL AS DISTINGUISHING MARKS RELATING TO THE SERVICE. OP.8246976. (2) G.A.B.S. (PTY) LTD ID NO 920123407. (3) DISTRICT: GANYESA. POSTAL ADDRESS: P.O. BOX 1795, CAPE TOWN, 8000. (4) NEW APPLICATION. (5) 1 X 91 PASSENGERS. (6) THE CONVEYANCE OF OTHER. (7) AUTHORITY: BUS ROUTES: ******** PASSENGERS AND THEIR PERSONAL EFFECTS, LUGGAGE AND PARCELS WITHIN THE MAGISTERIAL DISTRICTS OF THE CAPE, WYNBERG, BELLVILLE, SIMONSTOWN, GOODWOOD AND KUILSRIVER AND PASSENGERS AND THEIR PERSONAL EFFECTS, LUGGAGE AND PARCELS OVER THE FOLLOWING ROUTES CITY - BLOUBERG - MELKBOSSTRAND - FROM RIEBEECK STREET, ADDERLEY STREET, HEERENGRACHT, HERTZOG BOULEVARD, PIROW STREET, NATIONAL ROAD, MARINE DRIVE. PAARDEN ISLAND ROAD, CARLISLE STREET, NEPTUNE STREET, SERVICE ROAD, SECTION STREET, KOEBERG ROAD TO KILLARNEY, THEN BLOUBERG MAIN ROAD, OTTO DU PLESSIS DRIVE, SIR DAVID BAIRD DRIVE, BLOUBERG, THEN ALONG SIR BAIRD DRIVE, OTTO DU PLESSIS DRIVE, 11TH AVENUE (MELKBOSSTRAND), MOSTERT STREET, TO TERMINUS IΝ 6TH AVENUE: RETURNING VIA 6TH AVENUE, OTTO DU PLESSIS DRIVE, THEN SAME ROUTE AS FAR AS HEERENGRACHT, HANS STRIJDOM AVENUE, LONG STREET TO RIEBEECK STREET. SCOTTSDENE (KRAAIFONTEIN) - HOCROFT FARM - DURBANVILLE FROM SCOTTSDENE (KRAAIFONTEIN) ALONG THE OLD PAARL ROAD LEFT INTO AND ALONG THE FISANTEKRAAL - AGTER PAARL ROAD THEN LEFT INTO AND ALONG THE MALMESBURY - DURBANVILLE ROAD TO A TERMINAL POINT IN DURBANVILLE. RETURN VIA THE SAME ROUTE. BELLVILLE STATION - KRAAIFONTEIN - SCOTTSDENE AND DE NOVO FROM BLANCKENBERG STREET AND/OR CHARL MALAN STREET ALONG RAILWAY STREET, WILSHAMER STREET, CHARL MALAN STREET, DURBAN STREET, VOORTREKKER ROAD, OLD PAARL ROAD, AS FAR AS DE NOVO - RETURNING VIA OLD PAARL ROAD, VOORTREKKER ROAD, DURBAN STREET, RAILWAY STREET, BLANCKENBERG STREET AND WILSHAMMER STREET TO CHARL MALAN STREET. BELLVILLE STATION - BLACKHEATH - LAYMORE FARM FROM BELLVILLE STATION, VIA SOUTH STREET, BLANCKENBERG STREET, WILSHAMMER

STREET, CHARL MALAN STREET, VOORTREKKER ROAD, STRAND ROAD, STATION ROAD TO KUILS RIVER STATION, RETURNING TO STRAND ROAD AND CONTINUING AS FAR AS: A. JUNCTION OF WIMBLEDON ROAD, THEN ALONG WIMBLEDON ROAD TO B.M.C. MOTOR COMPANY WORKS, RETURNING VIA SAME ROUTE TO BELLVILLE STATION. B. LAYMORE FARM, RETURNING VIA SAME ROUTE TO BELLVILLE STATION. EERSTE RIVER - KLEINVLEI ****************** FROM EERSTE RIVER STATION VIA THE STRAND ROAD THEN ALONG KLEINVLEI STREET AND KEEROM STREET TO A POINT AT THE END OF THE EXISTING KEEROM STREET NEAR ITS INTERSECTION WITH PROTEA AVENUE. RETURN VIA THE SAME ROUTE TO EERSTE RIVER STATION. MOWBRAY - CALTEX REFINERY - POTSDAM ***** FROM MOWBRAY VIA DURBAN ROAD, KLIPFONTEIN ROAD, ATHLONE, KLIPFONTEIN ROAD. VANGUARD DRIVE, GUNNERS CIRCLE, VANGUARD DRIVE AND BOUNDARY ROAD AND MALMESBURY NATIONAL ROAD (N7), TO CALTEX (AFRICA) LIMITED REFINERY AND POTSDAM. KILLARNEY - NUCLEAR POWER STATION AT DUINEFONTEIN FROM THE CAMBRIDGE HOTEL, MILNERTON VIA KOEBERG ROAD TO KILLARNEY THEN VIA BLOUBERG MAIN ROAD, OTTO DU PLESSIS DRIVE, SIR DAVID BAIRD DRIVE, BLOUBERG THEN ALONG SIR DAVID BAIRD DRIVE, OTTO DU PLESSIS DRIVE, 11TH AVENUE (MELKBOSSTRAND) MOSTERT STREET AS FAR AS MELKBOSSTRAND TERMINUS IN 6TH AVENUE THEN ALONG THE DUINEFONTEIN ROAD AS FAR AS THE NUCLEAR POWER STATION AT DUINEFONTEIN. RETURN VIA THE SAME ROUTE. HANOVER PARK - FIRGROVE (DIRECT) FROM FIRGROVE STATION ROAD, INTO VOORTREKKER ROAD PASS FAURE STATION, LEFT INTO THE STELLENBOSCH NATIONAL ROAD, RIGHT INTO OLD STRAND ROAD, LEFT TNTO THE KUILS RIVER NATIONAL ROAD, RIGHT INTO THE SWARTKLIP ROAD, OVER THE RAILWAY CROSSING TO CROSSROADS AT PHILIPPI. ALONG LANSDOWNE ROAD INTO HANOVER PARK AVENUE, SURRAN ROAD, STONELANDS ROAD, LONSTON ROAD, TO A TERMINAL POINT IN LANSPORT ROAD, HANOVER PARK TERMINUS. RETURN VIA THE SAME ROUTE. FIRGROVE - HANOVER PARK (VIA COAST ROAD) ********************************** FROM FIRGROVE STATION VIA OLD STRAND ROAD LEFT INTO AND ALONG STELLENBOSCH ROAD OVER NATIONAL ROAD (N2) BRIDGE INTO THE COASTAL ROAD (BADEN POWELL DRIVE) RIGHT INTO AND ALONG SWARTKLIP ROAD LEFT INTO LANSDOWNE ROAD RIGHT INTO HEIN ROAD LEFT INTO LANSDOWNE ROAD AS FAR AS HANOVER PARK TERMINUS. RETURN VIA THE SAME ROUTE. DASSENBERG - KILLARNEY ******** FROM DASSENBERG - SIDING AND CHATSWORTH ALONG THE LOCAL ROAD TO ITS INTERSECTION WITH CAPE TOWN/MALMESBURY NATIONAL ROAD (N7) ALONG THE NATIONAL ROAD TO ITS INTERSECTION WITHIN THE ROAD LEADING TO POTSDAM. THROUGH POTSDAM TO AN INTERCHANGE POINT AT KILLARNEY. RETURN VIA SAME ROUTE. KILLARNEY - HANOVER PARK

***** FROM KILLARNEY VIA KOEBERG ROAD, PLATTERKLOOF ROAD, MALMESBURY NATIONAL ROAD (N7), VANGUARD DRIVE, HEIN ROAD AND LANSDOWNE ROAD TO HANOVER PARK TERMINUS. RETURN VIA SAME ROUTE. DASSENBERG SIDING - CAPE TOWN VIA NATIONAL ROAD ***** FROM DASSENBERG SIDING VIA CHATSWORTH AND GROENRIVIER ONTO AND ALONG THE NATIONAL ROAD (N7), KOEBERG ROAD, VOORTREKKER ROAD, ALBERT ROAD, RUSSEL STREET, SIR LOWRY ROAD, PIROW STREET OVER PIROW BRIDGE TO TERMINAL POINT ON THE CAPE TOWN GOLDEN ACRE. RETURN VIA THE SAME ROUTE, SUBJECT TO THE CONDITION THAT ON THE FORWARD JOURNEY TO CAPE TOWN NO PASSENGERS BE PICKED UP ALONG THE NATIONAL ROAD (N7) AND ON THE RETURN JOURNEY FROM CAPE TOWN NO PASSENGERS BE SET DOWN ALONG THE NATIONAL ROAD (N7). MALMESBURY ROUTE DESCRIPTION: ****** A) MALMESBURY VIA ABBOTSDALE/KILLARNEY - CAPE TOWN DEPART MALMESBURY TERMINUS IN ZAMIA STREET, LEFT JAKARANDA, LEFT UNKNOWN STREET, LEFT IRIS, RIGHT GARDENIA, RIGHT HANEKOM, LEFT LEEUBEKKIE, LEFT HIVICUS, RIGHT GARDENIA, LEFT FRAISIA, LEFT ACRELAAN, RIGHT JAKARANDA, RIGHT ACACIA, LEFT DISIA, RIGHT ABBOTSDALE ROAD, LEFT N7, RIGHT POTSDAM, KOEBERG ROAD, (VIA KILLARNEY) KOEBERG ROAD, RIGHT VOORTREKKER ROAD, RIGHT AROUND SALT RIVER TRAFFIC CIRCLE INTO ALBERT ROAD, NEWMARKET ROAD, STRAND STREET EXT., LEFT BUITEKANT STREET TO CAPE TOWN, GOLDEN ACRE. B) CAPE TOWN - MALOMESBURY VIA KILLARNEY/ABBOTSDALE DEPART FROM CAPE GOLDEN ACRE, TO BUITEKANT STREET RIGHT STRAND STREET EXT. NEWMARKET ROAD, ALBERT ROAD, INTO SALT RIVER TRAFFIC CIRCLE ARUND LEFT VOORTREKKER ROAD, LEFT KOEBERG ROAD (VIA KILLARNEY) KOEBERG ROAD, POTSDAM, LEFT N7 RIGHT ABBOTDALE ROAD, LEFT DISIA, RIGHT ACACIA, LEFT JAKARANDA, LEFT ACRELAAN RIGHT FRAISIA RIGHT GARDENIA LEFT HIVICUS, RIGHT LEEUBEKKIE RIGHT HANEKOM LEFT GARDENIA, LEFT IRIS, RIGHT UNKNOWN STREET, RIGHT JAKARANDA, RIGHT ZAMIA STREET, TO MALMESBURY TERM. C) CAPE TOWN - WESBANK (MALMESBURY) VIA KILLARNEY/ABBOTSDALE DEPART FROM CAPE TOWN TO BUITEKANT STREET RIGHT, RIGHT STRAND STREET EXT., NEWMARKET ROAD, ALBERT ROAD, INTO SALT RIVER TRAFFIC CIRCLE AROUND LEFT VOORTREKKER ROAD, LEFT KOEBERG (VIA KILLARNEY) KOEBERG ROAD, POTSDAM, LEFT N7 RIGHT ABBOTSDALE ROAD, LEFT DISIA, RIGHT ACACIA, LEFT JAKARANDA, LEFT ACRELAAN, RIGHT FRAISIA, RIGHT GARDENIA, LEFT HIVICUS, RIGHT LEEUBEKKIE, RIGHT HANEKOM, LEFT GARDENIA, LEFT IRIS, RIGHT UNKNOWN STREET, RIGHT JAKARANDA, RIGHT ZAMIA STREET, IN VIA MALMESBURY TERM VIA IRIS ROAD, ALPHA. RIGHT MYRTLE ROAD, RIGHT THEN WESTBANK PARKING AREA. D) WESBANK (MALMESBURY) - CAPE TOWN VIA ABBOTSDALE/KILLARNEY DEPART FROM WESBANK PARKING AREA, THEN LEFT MYRTLE ROAD, RIGHT ALPHA, TRTS ROAD VIA MALMESBURY TERMINUS IN ZAMIA STREET, LEFT JAKARANDA, LEFT UNKNOWN STREET, LEFT IRIS, RIGHT GARDENIA, RIGHT HANEKOM, LEFT LEEUBEKKIE, LEFT

No. 35418 543

HIVICUS, RIGHT GARDENIA, LEFT FRAISIA, LEFT ACRELAAN, RIGHT JAKARANDA, RIGHT ACACIA, LEFT DISIA, RIGHT ABBOTSDALE ROAD, LEFT N7, RIGHT POTSDAM, KOEBERG ROAD, (VIA KILLLARNEY) KOEBERG ROAD, RIGHT VOORTREKKER ROAD, RIGHT AROUND SALT RIVER TRAFFIC CIRCLE INTO ALBERT ROAD, NEWMARKET ROAD, STRAND STREET EXT., LEFT BUITEKANT STREET TO CAPE TOWN GOLDEN ACRE. E) MALMESBURY - A.D.E. VIA ABBOTSDALE/KALBASKRAAL/ATLANTIS IND DEPART MALMESBURY TERMINUS IN ZAMIA STREET, LEFT JAKARANDA, LEFT UNKNOWN STREET, LEFT IRIS, RIGHT GARDENIA, RIGHT HANEKOM, LEFT LEEUBEKKIE, LEFT HIVICUS, RIGHT GARDENIA, LEFT FRAISIA, LEFT ACRELAAN, RIGHT JAKARANDA, RIGHT ACACIA, LEFT DISIA, RIGHT ABBOTSDALE ROAD, LEFT N7, LEFT INTO KALBASKRAAL ROAD, THEN RETURN VIA KALBASKRAAL ROAD TOWARDS N7, THEN TURN LEFT ONTO N7, RIGHT KLEIN DASSENBERG DRIVE, RIGHT MELKBOS (ATLANTIS IND), LEFT CHRISTOPHER STARKE, THEN ACROSS CHAREL UYS INTO CHRISTOPHER STARKE, LEFT JOHN VAN NIEKERK, THEN OVER CHAREL UYS INTO JOHAN VAN NIEKERK, THEN RIGHT NEIL HARE, RIGHT CHARLES PIERS, RIGHT VIA WILLIAM GOURLAY TO A.D.E. F) A.D.E. MALMESBURY VIA ATLANTIS IND/KALBASKRAAL/ABBOTSDALE DEPART FROM A.D.E. TO GOURLAY WILLIAM VIA LEFT CHARLES PIERS, LEFT NEIL HARE, THEN LEFT JOHN VAN NIEKERK, INTO CHAREL UYS, THEN OVER JOHAN VAN NIEKERK, CHRISTOPHER STARKE, INTO CHAREL UYS, THEN CHRISTOPHER STARKE, RIGHT (ATLANTIS IND) MELKBOS LEFT KLEIN DASSENBERG DRIVE, LEFT N7 ONTO TURN RIGHT N7 RIGHT TOWARDS KALBASKRAAL ROAD, VIA THEN RETURN RIGHT ABBOTSDALE ROAD, LEFT DISIA, RIGHT ACACIA, LEFT JAKARANDA, LEFT ACRELAAN, RIGHT FRAISIA, RIGHT GARDENIA, LEFT HIVICUS, RIGHT LEEUBEKKIE RIGHT HANEKOM, LEFT GARDENIA, LEFT IRIS, RIGHT UNKNOWN STREET, JAKARANDA, RIGHT ZAMIA STREET, TO MALMESBURY TERM. G) MALMESBURY VIA ABBOTSDALE/KALBASKRAAL/KILLARNEY - CAPE TOWN DEPART MALMESBURY TERMINUS IN ZAMIA STREET, LEFT JAKARANDA, LEFT UNKNOWN STREET, LEFT IRIS, RIGHT GARDENIA, RIGHT HANEKOM, GARDENIA, RIGHT HANEKOM, LEFT LEEUBEKKIE, LEFT HIVICUS, RIGHT GARDENIA, LEFT FRAISIA, LEFT ACRELAAN, RIGHT JAKARANDA, RIGHT ACACIA, LEFT DISIA, RIGHT ABBOTSDALE ROAD, LEFT Ν7, RIGHT POTSDAM, KOEBERG ROAD, (VIA KILLARNEY) KOEBERG ROAD, RIGHT VOORTREKKER ROAD, RIGHT AROUND SALT RIVER TRAFFIC CIRCLE INTO ALBERT ROAD, NEWMARKET ROAD, STRAND STREET EXT., LEFT BUITEKANT STREET TO CAPE TOWN GOLDEN ACRE. H) CAPE TOWN - MALMESBURY VIA KILLARNEY / KALBASKRAAL / ABBOTSDALE DEPART FROM CAPE TOWN GOLDEN ACRE TO BUITEKANT STREET, RIGHT STRAND STREET, EXT NEWMARKET ROAD, ALBERT ROAD, INTO SALT RIVER TRAFFIC CIRCLE AROUND LEFT VOORTREKKER ROAD, LEFT KOEBERG ROAD, (VIA KILLARNEY) KOEBERG ROAD, POTSDAM LEFT N7 RIGHT ABBOTSDALE ROAD, LEFT DISIA LEFT JARKANDA, RIGHT ACRELAAN, RIGHT FRAISIA, RIGHT GARDENIA LEFT HIVICUS, RIGHT LEEUBEKKIE, RIGHT HANEKOM, LEFT GARDENIA, LEFT IRIS RIGHT UNKNOWN STREET, RIGHT JAKARANDA, RIGHT ZAMIA STREET, TO MALMESBURY TERM. I) MALMESBURY - PHILIDELHIA *****

DEPART MALMESBURY TERMINUS VIA MALMESBURY MAIN ROAD, LEFT OLD MAMRE/DARLING ROAD, LEFT PHILAPDELPHIA ROAD TO PHILADELPHIA TERMINUS. J) PHILADELPHIA - MALMESBURY DEPART FROM RIGHT PHILAPDELPHIA ROAD TO PHILADELPHIA TERMINUS, RIGHT OLD MAMRE/DARLING ROAD, MALMESBURY TERMINUS VIA MALMESBURY MAIN ROAD. K) MALMESBURY - DASSENBERG VIA ABBOTSDALE/KALBASKRAAL DEPART MALMESBURY TERMINUS IN ZAMIA STREET, LEFT JAKARANDA, LEFT UNKNOWN STREET, LEFT IRIS, RIGHT GARDENIA, RIGHT HANEKOM, LEFT LEEUBEKKIE, LEFT HIVICUS, RIGHT GARDENIA, LEFT FRAISIA, LEFT ACRELAAN, RIGHT JAKARANDA, RIGHT ACACIA, LEFT DISIA, RIGHT ABBOTSDALE ROAD, RIGHT N7 LEFT DASSENBERG MAIN ROAD TO DASSENBERG TERMINUS L) DASSENBERG - MALMESBURY ***** DEPART FROM DASSENBERG TERM TO DASSEBERG MAIN ROAD, RIGHT DARLING ROAD/OLD MAMRE INTO MALMESBURY ROAD, VIA MALMESBURY. M) MALMESBURY - DASSENBERG ***** DEPART MALMESBURY TERMINUS VIA MALMESBURY ROAD LEFT INTO OLD MAMRE/DARLING ROAD, LEFT DASSENBERG MAIN ROAD TO DASSENBERG TERMINUS. N) CHATSWORTH VIA DASSENBERG - MALMESBURY DEPART CHATSWORTH TERMINUS IN QUEENS ROAD, LEFT HUDSONSEN ROAD, RIGHT 1ST AVENUE, LEFT MALMESBURY ROAD, RIGHT LINKS, RIGHT MOUNTVIEW ROAD, RIGHT 2NDAVENUE, LEFT ABBOT STREET, RIGHT 5TH AVENUE INTO CHATSWORTH MAIN ROAD, LEFT DASSENBERG MAIN ROAD, LEFT N7, VIA MALMESBURY ROAD TO MALMESBURY TERMINUS. O) MALMESBURY - CHATSWORTH VIA DASSENBERG DEPART FROM MALMESBURY TERMINUS TO MALMESBURY ROAD VIA N7 RIGHT DASSENBERG MAIN ROAD, RIGHT CHARTWORTH MAIN ROAD, INTO 5TH AVENUE, LEFT ABBOT STREET, RIGHT 2ND AVENUE LEFT MOUNTVIEW ROAD LEFT LINKS, LEFT MALMESBURY ROAD, RIGHT 1ST AVENUE, LEFT HUDSONSEN ROAD, RIGHT QUEENS ROAD, IN CHATWORTH TERM. P) DARLING - MALMESBURY ***** DEPART DARLING TERMINUS IN 17TH AVENUE, LEFT DURBAN ROAD, LEFT CALEDON, RIGHT CHURCH STREET, LEFT INTO OLD MAMRE/DARLING STREET, LEFT MALMESBURY ROAD TO TERMINUS. Q) MALMESBURY - DARLING ***** DEPART FROM TERMINUS TO MALMESBURY RIGHT DARLING/OLD MAMRE INTO RIGHT CHURCH STREET LEFT CALEDON, RIGHT DURBAN ROAD, RIGHT 17TH AVENUE DARLING TERMINUS. MALMESBURY - CAPE TOWN ****** NOT MORE THAN 15 RESIDENTS OF MALMESBURY AND KALBASKRAAL AND RESIDENTS OF MALMESBURY, ABBOTSDALE, KALBASKRAAL AND VAN SCHOORSDRIF - EMPLOYED OR AT SCHOOL IN CAPE TOWN AND VICINITY - BETWEEN WESBANK, MALMESBURY AND THE STATION DECK, CAPE TOWN VIA - THE SAME ROUTE.

ABBOTSDALE - CAPE TOWN ***** FROM MALMESBURY ALONG NATIONAL ROAD, AS FAR AS ROAD LEADING TO ABBOTSDALE. THEN THROUGH ABBOTSDALE AND KALBASKRAAL BACK INTO AND ALONG THE NATIONAL ROAD, TYGERVALLEY ROAD, KOEBERG ROAD, THROUGH MILNERTON AND BROOKLYN INTO MAITLAND THEN VIA VOORTREKKER ROAD, ALBERT ROAD, RUSSEL STREET, SIR LOWRY ROAD AND PIROW STREET, TO TERMINAL POINT ON THE CAPE TOWN STATION DECK. RETURNING VIA THE SAME ROUTE AS FAR AS THE TERMINAL POINT IN ABBOTSDALE, THEN BACK ONTO AND ALONG THE OLD CAPE TOWN/MALMESBURY ROAD INTO MALMESBURY. PHILADELPHIA - CAPE TOWN ****** FROM MALMESBURY ALONG THE OLD MALMESBURY/CAPE TOWN ROAD AS FAR AS THE ROAD LEADING INTO ABBOTSDALE - RETURNING TO MALMESBURY VIA THE SAME ROUTE AND THEN VIA NATIONAL ROAD, THROUGH PHILADELPHIA TO VAN SCHOORSDRIFT, THEN VTA STEELWATER AND KALKFONTEIN, BACK ONTO AND ALONG THE NATIONAL ROAD AND KOEBERG ROAD, THROUGH MILNERTON INTO MAITLAND, THEN VIA VOORTREKKER ROAD, ALBERT ROAD, RUSSEL STREET, SIR LOWRY ROAD AND PIROW STREET TO TERMINAL POINT ON THE CAPE TOWN STATION DECK. RETURNING VIA THE SAME ROUTE AS FAR AS THE TERMINAL POINT IN ABBOTSDALE THEN BACK ONTO AND ALONG THE NATIONAL ROAD INTO MALMESBURY. KALBASKRAAL - CAPE TOWN ***** FROM MALMESBURY ALONG OLD MALMESBURY/CAPE TOWN ROAD INTO ABBOTSDALE THEN RETURNING TO AND ALONG SAME ROAD THROUGH KALBASKRAAL ONTO AND ALONG THE NATIONAL ROAD, TIGERVALLEY ROAD AND KOEBERG ROAD, THROUGH MILNERTON INTO MAITLAND THEN VIA VOORTREKKER ROAD, ALBERT ROAD, RUSSEL STREET, SIR LOWRY ROAD, PIROW STREET TO TERMINAL POINT ON THE CAPE TOWN STATION DECK. RETURNING VIA THE SAME ROUTE. MALMESBURY - CAPE TOWN (NATIONAL ROAD) FROM MALMESBURY ALONG NATIONAL ROAD AND KOEBERG ROAD, THROUGH MILNERTON INTO MAITLAND THEN VIA VOORTREKKER ROAD, ALBERT ROAD, RUSSEL STREET, SIR LOWRY ROAD, PIROW STREET TO TERMINAL POINT ON THE CAPE TOWN STATION DECK. RETURN VIA THE SAME ROUTE. MAMRE - CAPE TOWN (VIA PELLA) -***** FROM MAMRE VIA MAMRE LOCAL ROAD, DARLING ROAD AND MISSION ROAD TO PELLA, BACK ONTO AND ALONG THE DARLING ROAD AND CAPE TOWN/MALMESBURY NATIONAL ROAD, ALONG NATIONAL ROAD AND KOEBERG ROAD THROUGH POTSDAM, KILLARNEY, MILNERTON AND BROOKLYN ONTO VOORTREKKER ROAD, NEWMARKET STREET, RUSSEL STREET, SIR LOWRY ROAD, PIROW STREET, OVER PIROW BRIDGE TO TERMINAL POINT ON CAPE TOWN STATION DECK. RETURN VIA THE SAME ROUTE. MAMRE - CAPE TOWN VIA PELLA, PAARL/CAPE TOWN AND MALMESBURY/CAPE TOWN NATIONAL ROAD: ** FROM MAMRE VIA LOCAL ROAD, DARLING ROAD AND MISSION ROAD INTO PELLA, THEN VIA DARLING ROAD, MALMESBURY/CAPE TOWN NATIONAL ROAD, PAARL/CAPE TOWN NATIONAL ROAD, KOEBERG ROAD, VOORTREKKER ROAD, ALBERT ROAD, NEWMARKET STREET, RUSSEL STREET, SIR LOWRY ROAD, PIROW STREET OVER PIROW BRIDGE TO

CAPE TOWN STATION DECK. RETURN VIA THE SAME ROUTE.

MAMRE - CAPE TOWN (VIA MELKBOSSTRAND)

FROM MAMRE VIA MAMRE LOCAL ROAD AND DARLING ROAD TO ITS INTERSECTION WITH CAPE TOWN/DARLING ROAD, ALONG MELKBOSSTRAND/DARLING ROAD TO MELKBOSSTRAND, THEN ALONG THE COAST ROAD TO BLOUBERGSTRAND, THEN VIA KILLARNEY, MILNERTON AND BROOKLYN ONTO VOORTREKKER ROAD AT MAITLAND, CONTINUING ALONG VOORTREKKER ROAD, ALBERT ROAD, NEWMARKET STREET, RUSSEL STREET, SIR LOWRY ROAD, PIROW STREET OVER PIROW BRIDGE TO TERMINAL POINT ON THE CAPE TOWN STATION DECK. RETURN VIA THE SAME ROUTE. MAMRE - CAPE TOWN (VIA DASSENBERG, CHATSWORTH AND ADDERLEY ROAD) FROM MAMRE VIA SAXONWORLD, CHATSWORTH AND DASSENBERG ONTO NATIONAL ROAD, THEN VIA PHILADELPHIA, ADDERLEY ROAD, DURBANVILLE, BELLVILLE, VOORTREKKER ROAD, ALBERT ROAD, NEWMARKET STREET, RUSSEL STREET, SIR LOWRY ROAD, PIROW STREET OVER PIROW BRIDGE TO TERMINAL POINT ON THE CAPE TOWN STATION DECK. RETURN VIA THE SAME ROUTE. DARLING - MAMRE - CAPE TOWN (VIA PAARDEN EILAND) FROM TERMINAL POINT AT THE ENTRANCE TO THE TOWNSHIP AT DARLING, THROUGH MAMRE ALONG DARLING ROAD TO ITS JUNCTION WITH THE MALMESBURY/CAPE TOWN NATIONAL ROAD, THEN VIA POTSDAM, KILLARNEY, MILNERTON, KOEBERG ROAD, WYATT STREET (PAARDEN EILAND) SECTION STREET, MARINE DRIVE, TABLE BAY BOULEVARD (WOODSTOCK), LOWER CHURCH STREET, NEW MARKET STREET, RUSSEL STREET, SIR LOWRY ROAD, PIROW STREET, PIROW BRIDGE TO TERMINAL POINT ON CAPE TOWN STATION DECK. RETURN VIA THE SAME ROUTE. NYANGA/GUGULETU TO CALTEX REFINERY/POTSDAM FROM NYANGA TERMINUS VIA GUGULETU AND ROADS NY6 AND NY1 TO KLIPFONTEIN ROAD THEN VIA: (A) VANGUARD DRIVE (AND LANGA) AND GUNNERS CIRCLE; AND/OR (B) NYANGA WEST ROAD, BOUNDARY ROAD, VANGUARD DRIVE, MALMESBURY NATIONAL ROAD TO CALTEX (AFRICA) LIMITED REFINERY AND POTSDAM AND RETURN VIA THE SAME ROUTE. MFULENI TO KUILS RIVER STATION VIA BLACKHEATH STATION: ROUTE A:- FROM MFULENI TOWNSHIP VIA UNNAMED ACCESS ROAD. FROM TOWNSHIP, UNNAMED ROAD, UNNAMED ROAD, UNNAMED ROAD, UNNAMED ROAD, UNNAMED ROAD, UNNAMED ROAD, MAIN ROAD, CAMPAGNE STREET, FABRIEK STREET, UNNAMED ROAD, SAMMY ROAD, STATION ROAD. RETURN VIA THE SAME ROUTE. ROUTE B - MFULENI TO KUILS RIVER STATION VIA NOOIENSFONTEIN ROAD - FROM MFULENI TOWNSHIPS VIA UNNAMED ROAD. FROM TOWNSHIPS, UNNAMED ROAD, NOOIENSFONTEIN ROAD, RAILWAY BRIDGE, DE KUILERN STREET, MURRAY STREET, UNNAMED ROAD, SAMMY ROAD, STATION ROAD. RETURN VIA THE SAME ROUTE. ROUTE C: - MFULENI - NYANGA AND GUGULETU - FROM MFULENI VIA UNNAMED ROAD, THEN ALONG OLD STRAND - CAPE TOWN ROAD TO ITS JUNCTION WITH NATIONAL ROAD N2 AT SWARTKLIP JUNCTION. THEN VIA NATIONAL ROAD N2 AS FAR AS BORCHARDS QUARRY ROAD. THEN ALONG BORCHARDS QUARRY ROAD, NY108, OWEN DRIVE, MILLERS STREET, ZWELITSHA DRIVE, SITHANDATU AVENUE, TERMINUS STREET, NY78, NY1, NY109 TO TERMINUS AT HEIDEVELD STATION. RETURN JOURNEY VIA THE SAME ROUTE. ROUTE D - MFULENI - FAURE - FROM MFULENI VIA UNNAMED ROAD THEN ALONG OLD CAPE TOWN - STRAND ROAD AS FAR AS FAURE. RETURN VIA THE SAME ROUTE. KHAYELITSHA - SOMERSET WEST ****** FROM KHAYELITSHA BUS TERMINUS VIA KHAYELITSHA, LINK ROAD TO SITE C (SITE

No. 35418 547

SERVICE CAMP), THROUGH SITE C TO SWARTKLIP ROAD, RIGHT ONTO KUILS RIVER FREEWAY, ONTO N2 TOWARDS SOMERSET WEST, LEFT R44, RIGHT MAIN ROAD, RIGHT CHURCH STREET TO SOMERSET WEST BUS TERMINUS. RETURN OVER THE REVERSE OF THE ABOUT ROUTE. ATLANTIS ****** A) ATLANTIS - SAXONSEA (INTERNAL) FROM C/O STARKE AND C. UYS VIA C UYS, KERRIA STREET, GARDENIA STREET, OVER CHAREL UYS STREET INTO GARDENIA STREET, GROSVENORE, PALMER, MEERMIN, REYGERSDAL, CHAREL UYS, SAMPSON RIGHT AROUND WESFLEUR, ANNA LANE VIA GROSVENOR TO SAXONSEA TERMINUS AND RETURN. B) ATLANTIS - CNR HEIN AND KLIPFONTEIN ROAD, CAPE TOWN METROPOLITAN AREA ** DEPART SAXONSEA TERMINUS, GROSVENOR, ANNA LANE, BRUTUS, CHAREL UYS, REYGERSDAL, MEERMIN, PALMER AVENUE, GROSVENOR INTO GARDENIA, KERRIA, CHAREL UYS, DASSENBERG DRIVE, WESTCOAST ROAD, BLAAUWBERG (VIA TABLE VIEW SHOPPING CENTRE), KOEBERG ROAD, (VIA KILLARNEY TERMINUS), MONTAGUE DRIVE, BOSMANDAM ROAD, N7, VANGUARD DRIVE, KLIPFONTEIN ROAD, HEINS ROAD, LANSDOWNE ROAD, OTTERY ROAD, LONEDOWN ROAD, STONELANDS ROADS, SURREN ROAD, HANOVER PARK TERMINUS AND RETURN. C) ATLANTIS (WESFLEUR) - MAMRE AND RETURN ***** FROM A.D.E. VIA WILLIAM GOURLAY, CHARLES PIERS, NIEL HARE ROAD, JOHN VAN NIEKERK STREET, CHAREL UYS DRIVE, CHRISTOPHER STARKE, CHAREL UYS DRIVE, OLD MAMRE/DARLING ROAD, MAMRE MAIN ROAD, AROUND TRAFFIC CIRCLE, ENON ROAD, PARADISE ROAD, SILVERSTREAM ROAD, TO CNR. OLD MAMRE/DARLING ROAD AND RETURN. D) ATLANTIS (WESFLEUR) - MALMESBURY AND RETURN FROM A.D.E. VIA WILLIAM GOURLAY, CHARLES PIERS, NIEL HARE ROAD, JOHN VAN NIEKERK STREET, CHAREL UYS, JOHAN VAN NIEKERK STREET, CHRISTOPHER STARKE, CHAREL UYS, MELKBOS STREET (ATLANTIS INDUSTRIA), KLEIN DASSENBERG DRIVE, Ν7 TOWARDS KALBASKRAAL ROAD, ONTO KALBASKRAAL ROAD, N7, ABBOTSDALE ROAD, DISIA STREET, ACACIA STREET, JAKARANDA STREET, ACRELAAN, FRAISIA STREET, GARDENIA STREET, HIVICUS STREET, LEEUBEKKIE STREET, HANEKOM STREET, GARDENIA STREET, IRIS STREET, JAKARANDA STREET, ZAMIA STRAAT, MALMESBURY TERMINUS AND RETURN. TO AND FROM MITCHELLS PLAIN ***** A) MITCHELLS PLAIN - NYANGA STATION FROM THE TERMINUS IN MITCHELLS PLAIN (TOWN CENTRE), EISLEBEN ROAD OR WELTEVREDEN ROAD, LANSDOWNE ROAD, DUINEFONTEIN ROAD, NYANGA STATION AND RETURN. B) MITCHELLS PLAIN - MANNENBERG TERMINUS

MITCHELLS PLAIN TERMINUS (TOWN CENTRE), EISLEBEN ROAD OR WELTEVREDEN ROAD, LANSDOWNE ROAD, VYGEKRAAL STREET, MANENBERG TERMINUS AND RETURN. C) MITCHELLS PLAIN - BLUE WATERS HOLIDAY RESORT FROM TERMINUS IN MITCHELLS PLAIN (TOWN CENTRE), VIA SWARTKLIP ROAD TO THE MUNICIPAL OFFICE IN BLUE WATERS HOLIDAY RESORT AND RETURN. D) MITCHELLS PLAIN - SWARTKLIP INDUSTRIA FROM TERMINUS IN MITCHELLS PLAIN (TOWN CENTRE) VIA MORGENSTER TO THE TERMINUS AT SWARTKLIP INDUSTRIA AREA AND RETURN. E) MITCHELLS PLAIN - CROSSROADS ****** FROM TERMINUS IN MITCHELLS PLAIN (TOWN CENTRE) VIA EISLEBEN ROAD TO TERMINUS IN CROSSROADS AND RETURN. F) MITCHELLS PLAIN TERMINUS - MITCHELLS PLAIN RAILWAY STATION BETWEEN TERMINUS IN MITCHELLS PLAIN (TOWN CENTRE) AND THE RAILWAY STATION IN MITCHELLS PLAIN AND RETURN. G) MITCHELLS PLAIN INTERNAL ROUTE ********************************* LENTEGEUR STATION BUS TERMINUS, LAVENDER ROAD, MERRYDALE ROAD, SNAPDRAGON ROAD, EISLEBEN ROAD, EROS WAY, MITCHELL AVENUE, MORGENSTER ROAD, WESTGATE MALL, MORGENSTER ROAD, DAGBREEK STREET, PARK ROAD, THE CEDARS, WELTEVREDEN, SPINE ROAD, CARAVELLE ROAD, MERRYDALE ROAD, SPINE ROAD, KATDORING STREET 6TH AVENUE 7TH AVENUE, TOWN CENTRE TERMINUS AND RETURN. H) STRANDFONTEIN - BUCK ROAD TERMINUS ***** FROM STRANDFONTEIN (SUBURB OF MITCHELLS PLAIN) VIA STRANDFONTEIN ROAD, FIFTH AVENUE TO BUCK ROAD TERMINUS AND RETURN. I) STRANDFONTEIN - HANOVER PARK TERMINUS FROM STRANDFONTEIN (SUBURB OF MITCHELLS PLAIN) VIA STRANDFONTEIN ROAD, WETTON CIRCLE, LANSDOWNE ROAD TO HANOVER PARK TERMINUS AND RETURN TO STRANDFONTEIN. J) STRANDFONTEIN - MUIZENBERG ********* FROM STRANDFONTEIN (SUBURB OF MITCHELLS PLAIN) VIA BADEN POWELL DRIVE, ROYAL ROAD, BEACH ROAD TO ATLANTIC ROAD TERMINUS, MUIZENBERG AND RETURN VIA THE SAME ROUTE. K) MITCHELLS PLAIN - ATHLONE INDUSTRIA FROM MITCHELLS PLAIN (TOWN CENTRE) VIA WELTEVREDEN ROAD, LANSDOWNE ROAD, VANGUARD DRIVE, NEW TURFHALL ROAD, DAVID STREET, NOLL STREET, ANGELA STREET AND CLAUDE STREET TO ATHLONE INDUSTRIA AND RETURN VIA THE SAME ROUTE. THE FOLLOWING CONDITIONS ARE IMPOSED ON THIS OPERATING LICENCE IN RESPECT OF SCHEDULED BUS SERVICES. THE OPERATING LICENCE IS ISSUED FOR A PERIOD OF FIVE YEARS OR UNTIL THE CURRENT INTERIM CONTRACT IS REPLACED BY A NEGOTIATED CONTRACT (ENTERED INTO BETWEEN THE CITY OF CAPE TOWN AND THE GOLDEN ARROW BUS SERVICES) AS CONTEMPLATED IN SECTION 41 OF THE NATIONAL LAND TRANSPORT ACT (ACT 5 OF 2009), WHICHEVER OCCURS FIRST. WHERE THE INTERIM CONTRACT BETWEEN THE PROVINCIAL GOVERNMENT AND THE OPERATING LICENCE HOLDER (INCLUDING ALL ADDENDUMS TO THIS CONTRACT) IS

No. 35418 549

TERMINATED, THE OPERATING LICENCE WILL BE CANCELLED SUMMARILY. WHERE THE INTERIM CONTRACT IS AMENDED SO AS TO CHANGE THE AUTHORITY CONVEYED BY THE OPERATING LICENCE, OR TO EXTEND THE DURATION OF THE CONTRACT, THE PROVINCIAL REGULATORY ENTITY MUST AMEND THE OPERATING LICENCE ACCORDINGLY. THE SERVICE TO WHICH THE OPERATING LICENCE RELATES MUST BE PROVIDED IN ACCORDANCE WITH THE VEHICLE OPERATOR AGREEMENT ENTERED INTO BETWEEN THE PROVINCIAL GOVERNMENT AND THE OPERATING LICENCE HOLDER. CHARTER SERVICE ********* 1.FROM POINTS WITHIN A RADIUS OF 20 KM FROM THE OPERATOR'S PLACE OF BUSINESS AT CHRISTOPHER STARK ROAD, ATLANTIS TO PLACES SITUATED WITHIN AN AREA WITH A RADIUS OF 240 KILOMETRES AND RETURN. 2.FROM POINTS WITHIN A RADIUS OF 67 KM FROM THE OPERATOR'S PLACE OF BUSINESS AT 103 BOFORS CIRCLE, EPPING INDUSTRIA TO PLACES SITUATED WITHIN AN AREA WITH A RADIUS OF 240 KILOMETRES AND RETURN. 3. FROM POINTS WITHIN THE MAGISTERIAL DISTRICTS OF BELLVILLE, CAPE TOWN, SIMONSTOWN, WYNBERG, GOODWOOD, KUILS RIVER AND BRACKENFELL TO PLACES SITUATED WITHIN AN AREA WITH A RADIUS OF 240 KILOMETRES AND RETURN 4.FROM POINTS WITHIN A RADIUS OF 20KM FROM MAMRE TO PLACES SITUATED WITHIN AN AREA WITH A RADIUS OF 240 KILOMETRES AND RETURN. CONVEYANCE BY TENDER OR CONTRACT: ***** CONVEYANCE UNDERTAKEN AS AND WHEN REOUIRED - THE CONVEYANCE BY CONTRACT OR AGREEMENT WITH ANY INDUSTRIAL OR COMMERCIAL CONCERN ON THE FOLLOWING ROUTES: (A) WITHIN THE MAGISTERIAL DISTRICT OF THE CAPE, BELLVILLE, WYNBERG, GOODWOOD, KUILS RIVER AND SIMONSTOWN OF THE EMPLOYEES IN THE EMPLOY OF SUCH CONCERN BETWEEN RESIDENTIAL AREA AND PLACE OF EMPLOYMENT WITHIN THE MAGISTERIAL DISTRICTS OF THE CAPE, BELLVILLE, WYNBERG, GOODWOOD, KUILS RIVER AND SIMONSTOWN ALONG ANY EXISTING BUS ROUTE OPERATED BY THE HOLDER OR ALONG ANY COMBINATION OF SUCH ROUTES WITH A DEVIATION FROM OR TO POINTS SITUATED ON EXISTING BUS ROUTES TO OR FROM POINTS SITUATED WITHIN A RADIUS OF 3 KM FROM SUCH ROUTES AND RETURN. TIMETABLE: AS AND WHEN REQUIRED. SCALE OF CHARGES: AS CONTRACTED (B) PERSONS ATTENDING SOCIAL FUNCTIONS OR OTHER PLACES OF AMUSEMENT OR SIGHTSEEING TOURS TO PLACES OF INTEREST OR ATTENDING PICNICS AND SPORTS. FROM ANY PLACE SITUATED NOT MORE THAN 2KM FROM ANY OTHER PLACE SITUATED NOT MORE THAN 2 KM FROM AN EXISTING AUTHORISED ROUTE OF THE HOLDER. (C) PERSONS ATTENDING HOSPITALS OR CLINICS FOR THE PURPOSE OF RECEIVING MEDICAL TREATMENT OR UNDERGOING MEDICAL EXAMINATIONS FROM ANY PLACE SITUATED NOT MORE THAN 2 KM FROM ANY EXISTING AUTHORISED ROUTE OR THE HOLDER TO HOSPITALS OR CLINICS SITUATED NOT MORE THAN 2KM FROM AN EXISTING AUTHORISED ROUTE OF THE HOLDER AND RETURN. GENERIC CONDITIONS IMPOSED ON THIS OPERATING LICENCE IN TERMS OF SECTION 57(5) OF THE NLTA 5/2009: A).THAT THE SERVICE AUTHORIZED BY THE OPERATING LICENCE IS PROVIDED WITH

А

VEHICLE THAT IS AT ALL TIMES COMPLIANT WITH THE CONDITIONS OF THE NATIONAL ROAD TRAFFIC ACT (93 OF 1996) AND THE NATIONAL LAND TRANSPORT ACT (ACT 5 OF 2009). B).THAT THE SERVICE AUTHORIZED BY THE OPERATING LICENCES IS AT ALL TIMES PROVIDED IN A MANNER THAT IS SAFE FOR PASSENGERS AND THAT PASSENGERS ARE AΤ ALL TIMES TREATED WITH RESPECT AND DIGNITY. C).THAT THE OPERATING LICENCE ONLY BE USED IN RESPECT OF THE VEHICLE SPECIFIED THEREIN. D). THE OPERATOR MUST ENSURE THAT THE DRIVER OF THE VEHICLE SPECIFIED IN THE OPERATING LICENCE IS PROPERLY LICENCED AND HOLD THE REQUIRED PROFESSIONAL DRIVING PERMIT (PRDP). E). THAT THE OPERATOR AND HIS OR HER AUTHORISED EMPLOYEES ALWAYS MAINTAIN GOOD RELATIONS WITH THE GOVERNMENT DEPARTMENTS. F). THE OPERATOR OR HIS OR HER AUTHORISED EMPLOYEES MAY NOT THREATEN OR INTIMIDATE ANY PERSON OR FELLOW OPERATORS. G).WHERE THE OPERATOR OR HIS OR HER AUTHORISED EMPLOYEES IS INVOLVED IN VIOLENT CONFRONTATIONS, THE OPERATING LICENCE WILL BE SUMMARILY CANCELLED USING THE PROVISIONS OF SECTION 79 OF THE NLTA. H). THE OPERATOR AND HIS OR HER AUTHORISED EMPLOYEES MAY NOT DISRUPT ANY GOVERNMENT MEETINGS. I).THE VEHICLE SPECIFIED IN THIS OPERATING LICENCE IS REGISTERED IN THE NAME OF THE OPERATING LICENCE HOLDER J).A DUPLICATE ORIGINAL OPERATING LICENCE MARKED "FOR THE FILE" HAS BEEN ISSUED FOR THE SAME VEHICLE. THE SERIAL NUMBER OF THIS FACE VALUE DOCUMENT IS 3440602. THIS DUPLICATE DOCUMENT MUST BE KEPT IN A SAFE PLACE BY THE OPERATOR (NOT IN THE VEHICLE) AND CANNOT BE USED TO PROVIDE ANY FORM OF PUBLIC TRANSPORT SERVICE. K.WHERE THE ORIGINAL OPERATING LICENCE "MARKED FOR THE VEHICLE" IS LOST OR DAMAGED, THE HOLDER MUST IMMEDIATELY APPLY FOR A DUPLICATE OPERATING LICENCE. THE DUPLICATE ORIGINAL OPERATING LICENCE MARKED "FOR THE FILE" MAY HOWEVER BE USED BY THE OPERATOR DURING COURT CASES TO SHOW THAT THE VEHICLE IS LINKED TO A VALID OPERATING LICENCE. L).WHERE THE DUPLICATE ORIGINAL OPERATING LICENCE MARKED "FOR THE FILE" TS USED TO PROVIDE A PUBLIC TRANSPORT SERVICE WITH A VEHICLE NOT SPECIFIED THEREIN (DIFFERENT REGISTRATION, CHASSIS OR ENGINE NUMBER), THE OPERATING LICENCE WILL BE SUMMARILY WITHDRAWN USING THE PROVISIONS OF SECTION 79 OF THE NATIONAL LAND TRANSPORT ACT (ACT NO.5 OF 2009). IN SUCH CASES, THE OPERATOR WILL HAVE TO SURRENDER BOTH ORIGINAL OPERATING LICENCES AS WELL AS DISTINGUISHING MARKS RELATING TO THE SERVICE. OP.8246977. (2) G.A.B.S. (PTY) LTD ID NO 920123407. (3) DISTRICT: GANYESA. POSTAL ADDRESS: P.O. BOX 1795, CAPE TOWN, 8000. (4) NEW APPLICATION. (5) 1 X 91 PASSENGERS. (6) THE CONVEYANCE OF OTHER. (7) AUTHORITY: BUS ROUTES: ******* PASSENGERS AND THEIR PERSONAL EFFECTS, LUGGAGE AND PARCELS WITHIN THE MAGISTERIAL DISTRICTS OF THE CAPE, WYNBERG, BELLVILLE, SIMONSTOWN, GOODWOOD AND KUILSRIVER AND PASSENGERS AND THEIR PERSONAL EFFECTS, LUGGAGE AND

PARCELS OVER THE FOLLOWING ROUTES CITY - BLOUBERG - MELKBOSSTRAND - FROM RIEBEECK STREET, ADDERLEY STREET, HEERENGRACHT, HERTZOG BOULEVARD, PIROW STREET, NATIONAL ROAD, MARINE DRIVE, PAARDEN ISLAND ROAD, CARLISLE STREET, NEPTUNE STREET, SERVICE ROAD, SECTION STREET, KOEBERG ROAD TO KILLARNEY, THEN BLOUBERG MAIN ROAD, OTTO DU PLESSIS DRIVE, SIR DAVID BAIRD DRIVE, BLOUBERG, THEN ALONG SIR BAIRD DRIVE, OTTO DU PLESSIS DRIVE, 11TH AVENUE (MELKBOSSTRAND), MOSTERT STREET, TO TERMINUS ΙN 6TH AVENUE: RETURNING VIA 6TH AVENUE, OTTO DU PLESSIS DRIVE, THEN SAME ROUTE AS FAR AS HEERENGRACHT, HANS STRIJDOM AVENUE, LONG STREET TO RIEBEECK STREET. SCOTTSDENE (KRAAIFONTEIN) - HOCROFT FARM - DURBANVILLE FROM SCOTTSDENE (KRAAIFONTEIN) ALONG THE OLD PAARL ROAD LEFT INTO AND ALONG THE FISANTEKRAAL - AGTER PAARL ROAD THEN LEFT INTO AND ALONG THE MALMESBURY - DURBANVILLE ROAD TO A TERMINAL POINT IN DURBANVILLE. RETURN VIA THE SAME ROUTE. BELLVILLE STATION - KRAAIFONTEIN - SCOTTSDENE AND DE NOVO FROM BLANCKENBERG STREET AND/OR CHARL MALAN STREET ALONG RAILWAY STREET, WILSHAMER STREET, CHARL MALAN STREET, DURBAN STREET, VOORTREKKER ROAD, OLD PAARL ROAD, AS FAR AS DE NOVO - RETURNING VIA OLD PAARL ROAD, VOORTREKKER ROAD, DURBAN STREET, RAILWAY STREET, BLANCKENBERG STREET AND WILSHAMMER STREET TO CHARL MALAN STREET. BELLVILLE STATION - BLACKHEATH - LAYMORE FARM FROM BELLVILLE STATION, VIA SOUTH STREET, BLANCKENBERG STREET, WILSHAMMER STREET, CHARL MALAN STREET, VOORTREKKER ROAD, STRAND ROAD, STATION ROAD TO KUILS RIVER STATION, RETURNING TO STRAND ROAD AND CONTINUING AS FAR AS: A. JUNCTION OF WIMBLEDON ROAD, THEN ALONG WIMBLEDON ROAD TO B.M.C. MOTOR COMPANY WORKS, RETURNING VIA SAME ROUTE TO BELLVILLE STATION. B. LAYMORE FARM, RETURNING VIA SAME ROUTE TO BELLVILLE STATION. EERSTE RIVER - KLEINVLEI FROM EERSTE RIVER STATION VIA THE STRAND ROAD THEN ALONG KLEINVLEI STREET AND KEEROM STREET TO A POINT AT THE END OF THE EXISTING KEEROM STREET NEAR ITS INTERSECTION WITH PROTEA AVENUE. RETURN VIA THE SAME ROUTE TO EERSTE RIVER STATION. MOWBRAY - CALTEX REFINERY - POTSDAM ***** FROM MOWBRAY VIA DURBAN ROAD, KLIPFONTEIN ROAD, ATHLONE, KLIPFONTEIN ROAD, VANGUARD DRIVE, GUNNERS CIRCLE, VANGUARD DRIVE AND BOUNDARY ROAD AND MALMESBURY NATIONAL ROAD (N7), TO CALTEX (AFRICA) LIMITED REFINERY AND POTSDAM. KILLARNEY - NUCLEAR POWER STATION AT DUINEFONTEIN

FROM THE CAMBRIDGE HOTEL, MILNERTON VIA KOEBERG ROAD TO KILLARNEY THEN VTA BLOUBERG MAIN ROAD, OTTO DU PLESSIS DRIVE, SIR DAVID BAIRD DRIVE, BLOUBERG THEN ALONG SIR DAVID BAIRD DRIVE, OTTO DU PLESSIS DRIVE, 11TH AVENUE (MELKBOSSTRAND) MOSTERT STREET AS FAR AS MELKBOSSTRAND TERMINUS IN 6TH AVENUE THEN ALONG THE DUINEFONTEIN ROAD AS FAR AS THE NUCLEAR POWER STATION AT DUINEFONTEIN. RETURN VIA THE SAME ROUTE. HANOVER PARK - FIRGROVE (DIRECT) ****** FROM FIRGROVE STATION ROAD, INTO VOORTREKKER ROAD PASS FAURE STATION, LEFT INTO THE STELLENBOSCH NATIONAL ROAD, RIGHT INTO OLD STRAND ROAD, LEFT TNTO THE KUILS RIVER NATIONAL ROAD, RIGHT INTO THE SWARTKLIP ROAD, OVER THE RAILWAY CROSSING TO CROSSROADS AT PHILIPPI. ALONG LANSDOWNE ROAD INTO HANOVER PARK AVENUE, SURRAN ROAD, STONELANDS ROAD, LONSTON ROAD, TO A TERMINAL POINT IN LANSPORT ROAD, HANOVER PARK TERMINUS. RETURN VIA THE SAME ROUTE. FIRGROVE - HANOVER PARK (VIA COAST ROAD) FROM FIRGROVE STATION VIA OLD STRAND ROAD LEFT INTO AND ALONG STELLENBOSCH ROAD OVER NATIONAL ROAD (N2) BRIDGE INTO THE COASTAL ROAD (BADEN POWELL DRIVE) RIGHT INTO AND ALONG SWARTKLIP ROAD LEFT INTO LANSDOWNE ROAD RIGHT INTO HEIN ROAD LEFT INTO LANSDOWNE ROAD AS FAR AS HANOVER PARK TERMINUS. RETURN VIA THE SAME ROUTE. DASSENBERG - KILLARNEY ***** FROM DASSENBERG - SIDING AND CHATSWORTH ALONG THE LOCAL ROAD TO ITS INTERSECTION WITH CAPE TOWN/MALMESBURY NATIONAL ROAD (N7) ALONG THE NATIONAL ROAD TO ITS INTERSECTION WITHIN THE ROAD LEADING TO POTSDAM. THROUGH POTSDAM TO AN INTERCHANGE POINT AT KILLARNEY. RETURN VIA SAME ROUTE. KILLARNEY - HANOVER PARK ***** FROM KILLARNEY VIA KOEBERG ROAD, PLATTERKLOOF ROAD, MALMESBURY NATIONAL ROAD (N7), VANGUARD DRIVE, HEIN ROAD AND LANSDOWNE ROAD TO HANOVER PARK TERMINUS. RETURN VIA SAME ROUTE. DASSENBERG SIDING - CAPE TOWN VIA NATIONAL ROAD FROM DASSENBERG SIDING VIA CHATSWORTH AND GROENRIVIER ONTO AND ALONG THE NATIONAL ROAD (N7), KOEBERG ROAD, VOORTREKKER ROAD, ALBERT ROAD, RUSSEL STREET, SIR LOWRY ROAD, PIROW STREET OVER PIROW BRIDGE TO TERMINAL POINT ON THE CAPE TOWN GOLDEN ACRE. RETURN VIA THE SAME ROUTE, SUBJECT TO THE CONDITION THAT ON THE FORWARD JOURNEY TO CAPE TOWN NO PASSENGERS BE PICKED UP ALONG THE NATIONAL ROAD (N7) AND ON THE RETURN JOURNEY FROM CAPE TOWN NO PASSENGERS BE SET DOWN ALONG THE NATIONAL ROAD (N7). MALMESBURY ROUTE DESCRIPTION: ****** A) MALMESBURY VIA ABBOTSDALE/KILLARNEY - CAPE TOWN DEPART MALMESBURY TERMINUS IN ZAMIA STREET, LEFT JAKARANDA, LEFT UNKNOWN

No. 35418 553

STREET, LEFT IRIS, RIGHT GARDENIA, RIGHT HANEKOM, LEFT LEEUBEKKIE, LEFT HIVICUS, RIGHT GARDENIA, LEFT FRAISIA, LEFT ACRELAAN, RIGHT JAKARANDA, RIGHT ACACIA, LEFT DISIA, RIGHT ABBOTSDALE ROAD, LEFT N7, RIGHT POTSDAM, KOEBERG ROAD, (VIA KILLARNEY) KOEBERG ROAD, RIGHT VOORTREKKER ROAD, RIGHT AROUND SALT RIVER TRAFFIC CIRCLE INTO ALBERT ROAD, NEWMARKET ROAD, STRAND STREET EXT., LEFT BUITEKANT STREET TO CAPE TOWN, GOLDEN ACRE. B) CAPE TOWN - MALOMESBURY VIA KILLARNEY/ABBOTSDALE DEPART FROM CAPE GOLDEN ACRE, TO BUITEKANT STREET RIGHT STRAND STREET EXT. NEWMARKET ROAD, ALBERT ROAD, INTO SALT RIVER TRAFFIC CIRCLE ARUND LEFT VOORTREKKER ROAD, LEFT KOEBERG ROAD (VIA KILLARNEY) KOEBERG ROAD, POTSDAM, LEFT N7 RIGHT ABBOTDALE ROAD, LEFT DISIA, RIGHT ACACIA, LEFT JAKARANDA, LEFT ACRELAAN RIGHT FRAISIA RIGHT GARDENIA LEFT HIVICUS, RIGHT LEEUBEKKIE RIGHT HANEKOM LEFT GARDENIA, LEFT IRIS, RIGHT UNKNOWN STREET, RIGHT JAKARANDA, RIGHT ZAMIA STREET, TO MALMESBURY TERM. C) CAPE TOWN - WESBANK (MALMESBURY) VIA KILLARNEY/ABBOTSDALE DEPART FROM CAPE TOWN TO BUITEKANT STREET RIGHT, RIGHT STRAND STREET EXT., NEWMARKET ROAD, ALBERT ROAD, INTO SALT RIVER TRAFFIC CIRCLE AROUND LEFT VOORTREKKER ROAD, LEFT KOEBERG (VIA KILLARNEY) KOEBERG ROAD, POTSDAM, LEFT N7 RIGHT ABBOTSDALE ROAD, LEFT DISIA, RIGHT ACACIA, LEFT JAKARANDA, LEFT ACRELAAN, RIGHT FRAISIA, RIGHT GARDENIA, LEFT HIVICUS, RIGHT LEEUBEKKIE, RIGHT HANEKOM, LEFT GARDENIA, LEFT IRIS, RIGHT UNKNOWN STREET, RIGHT JAKARANDA, RIGHT ZAMIA STREET, IN VIA MALMESBURY TERM VIA IRIS ROAD, ALPHA, RIGHT MYRTLE ROAD, RIGHT THEN WESTBANK PARKING AREA. D) WESBANK (MALMESBURY) - CAPE TOWN VIA ABBOTSDALE/KILLARNEY DEPART FROM WESBANK PARKING AREA, THEN LEFT MYRTLE ROAD, RIGHT ALPHA, IRIS ROAD VIA MALMESBURY TERMINUS IN ZAMIA STREET, LEFT JAKARANDA, LEFT UNKNOWN STREET, LEFT IRIS, RIGHT GARDENIA, RIGHT HANEKOM, LEFT LEEUBEKKIE, LEFT HIVICUS, RIGHT GARDENIA, LEFT FRAISIA, LEFT ACRELAAN, RIGHT JAKARANDA, RIGHT ACACIA, LEFT DISIA, RIGHT ABBOTSDALE ROAD, LEFT N7, RIGHT POTSDAM, KOEBERG ROAD, (VIA KILLLARNEY) KOEBERG ROAD, RIGHT VOORTREKKER ROAD, RIGHT AROUND SALT RIVER TRAFFIC CIRCLE INTO ALBERT ROAD, NEWMARKET ROAD, STRAND STREET EXT., LEFT BUITEKANT STREET TO CAPE TOWN GOLDEN ACRE. E) MALMESBURY - A.D.E. VIA ABBOTSDALE/KALBASKRAAL/ATLANTIS IND DEPART MALMESBURY TERMINUS IN ZAMIA STREET, LEFT JAKARANDA, LEFT UNKNOWN STREET, LEFT IRIS, RIGHT GARDENIA, RIGHT HANEKOM, LEFT LEEUBEKKIE, LEFT HIVICUS, RIGHT GARDENIA, LEFT FRAISIA, LEFT ACRELAAN, RIGHT JAKARANDA, RIGHT ACACIA, LEFT DISIA, RIGHT ABBOTSDALE ROAD, LEFT N7, LEFT INTO KALBASKRAAL ROAD, THEN RETURN VIA KALBASKRAAL ROAD TOWARDS N7, THEN TURN LEFT ONTO N7, RIGHT KLEIN DASSENBERG DRIVE, RIGHT MELKBOS (ATLANTIS IND), LEFT CHRISTOPHER STARKE, THEN ACROSS CHAREL UYS INTO CHRISTOPHER STARKE, LEFT JOHN VAN NIEKERK, THEN OVER CHAREL UYS INTO JOHAN VAN NIEKERK, THEN RIGHT NEIL HARE, RIGHT CHARLES PIERS, RIGHT VIA WILLIAM GOURLAY TO A.D.E. F) A.D.E. MALMESBURY VIA ATLANTIS IND/KALBASKRAAL/ABBOTSDALE DEPART FROM A.D.E. TO GOURLAY WILLIAM VIA LEFT CHARLES PIERS, LEFT NEIL HARE, THEN LEFT JOHN VAN NIEKERK, INTO CHAREL UYS, THEN OVER JOHAN VAN

NIEKERK, CHRISTOPHER STARKE, INTO CHAREL UYS, THEN CHRISTOPHER STARKE, RIGHT (ATLANTIS IND) MELKBOS LEFT KLEIN DASSENBERG DRIVE, LEFT N7 ONTO TURN RIGHT N7 RIGHT TOWARDS KALBASKRAAL ROAD, VIA THEN RETURN RIGHT ABBOTSDALE ROAD, LEFT DISIA, RIGHT ACACIA, LEFT JAKARANDA, LEFT ACRELAAN, RIGHT FRAISIA, RIGHT GARDENIA, LEFT HIVICUS, RIGHT LEEUBEKKIE RIGHT HANEKOM, LEFT GARDENIA, LEFT IRIS, RIGHT UNKNOWN STREET, JAKARANDA, RIGHT ZAMIA STREET, TO MALMESBURY TERM. G) MALMESBURY VIA ABBOTSDALE/KALBASKRAAL/KILLARNEY - CAPE TOWN DEPART MALMESBURY TERMINUS IN ZAMIA STREET, LEFT JAKARANDA, LEFT UNKNOWN STREET, LEFT IRIS, RIGHT GARDENIA, RIGHT HANEKOM, GARDENIA, RIGHT HANEKOM, LEFT LEEUBEKKIE, LEFT HIVICUS, RIGHT GARDENIA, LEFT FRAISIA, LEFT ACRELAAN, RIGHT JAKARANDA, RIGHT ACACIA, LEFT DISIA, RIGHT ABBOTSDALE ROAD, LEFT Ν7. RIGHT POTSDAM, KOEBERG ROAD, (VIA KILLARNEY) KOEBERG ROAD, RIGHT VOORTREKKER ROAD, RIGHT AROUND SALT RIVER TRAFFIC CIRCLE INTO ALBERT ROAD, NEWMARKET ROAD, STRAND STREET EXT., LEFT BUITEKANT STREET TO CAPE TOWN GOLDEN ACRE. H) CAPE TOWN - MALMESBURY VIA KILLARNEY / KALBASKRAAL / ABBOTSDALE DEPART FROM CAPE TOWN GOLDEN ACRE TO BUITEKANT STREET, RIGHT STRAND STREET. EXT NEWMARKET ROAD, ALBERT ROAD, INTO SALT RIVER TRAFFIC CIRCLE AROUND LEFTVOORTREKKER ROAD, LEFT KOEBERG ROAD, (VIA KILLARNEY) KOEBERG ROAD, POTSDAM LEFT N7 RIGHT ABBOTSDALE ROAD, LEFT DISIA LEFT JARKANDA, RIGHT ACRELAAN, RIGHT FRAISIA, RIGHT GARDENIA LEFT HIVICUS, RIGHT LEEUBEKKIE, RIGHT HANEKOM, LEFT GARDENIA, LEFT IRIS RIGHT UNKNOWN STREET, RIGHT JAKARANDA, RIGHT ZAMIA STREET, TO MALMESBURY TERM. I) MALMESBURY - PHILIDELHIA DEPART MALMESBURY TERMINUS VIA MALMESBURY MAIN ROAD, LEFT OLD MAMRE / DARLING ROAD, LEFT PHILAPDELPHIA ROAD TO PHILADELPHIA TERMINUS. J) PHILADELPHIA - MALMESBURY DEPART FROM RIGHT PHILAPDELPHIA ROAD TO PHILADELPHIA TERMINUS, RIGHT OLD MAMRE/DARLING ROAD, MALMESBURY TERMINUS VIA MALMESBURY MAIN ROAD. K) MALMESBURY - DASSENBERG VIA ABBOTSDALE/KALBASKRAAL DEPART MALMESBURY TERMINUS IN ZAMIA STREET, LEFT JAKARANDA, LEFT UNKNOWN STREET, LEFT IRIS, RIGHT GARDENIA, RIGHT HANEKOM, LEFT LEEUBEKKIE, LEFT HIVICUS, RIGHT GARDENIA, LEFT FRAISIA, LEFT ACRELAAN, RIGHT JAKARANDA, RIGHT ACACIA, LEFT DISIA, RIGHT ABBOTSDALE ROAD, RIGHT N7 LEFT DASSENBERG MAIN ROAD TO DASSENBERG TERMINUS L) DASSENBERG - MALMESBURY ****** DEPART FROM DASSENBERG TERM TO DASSEBERG MAIN ROAD, RIGHT DARLING ROAD/OLD MAMRE INTO MALMESBURY ROAD, VIA MALMESBURY. M) MALMESBURY - DASSENBERG

DEPART MALMESBURY TERMINUS VIA MALMESBURY ROAD LEFT INTO OLD MAMRE/DARLING ROAD, LEFT DASSENBERG MAIN ROAD TO DASSENBERG TERMINUS. N) CHATSWORTH VIA DASSENBERG - MALMESBURY DEPART CHATSWORTH TERMINUS IN QUEENS ROAD, LEFT HUDSONSEN ROAD, RIGHT 1ST AVENUE, LEFT MALMESBURY ROAD, RIGHT LINKS, RIGHT MOUNTVIEW ROAD, RIGHT 2ND AVENUE, LEFT ABBOT STREET, RIGHT 5TH AVENUE INTO CHATSWORTH MAIN ROAD, LEFT DASSENBERG MAIN ROAD, LEFT N7, VIA MALMESBURY ROAD TO MALMESBURY TERMINUS. O) MALMESBURY - CHATSWORTH VIA DASSENBERG DEPART FROM MALMESBURY TERMINUS TO MALMESBURY ROAD VIA N7 RIGHT DASSENBERG MAIN ROAD, RIGHT CHARTWORTH MAIN ROAD, INTO 5TH AVENUE, LEFT ABBOT STREET. RIGHT 2ND AVENUE LEFT MOUNTVIEW ROAD LEFT LINKS, LEFT MALMESBURY ROAD, RIGHT 1ST AVENUE, LEFT HUDSONSEN ROAD, RIGHT QUEENS ROAD, IN CHATWORTH TERM. P) DARLING - MALMESBURY ****************** DEPART DARLING TERMINUS IN 17TH AVENUE, LEFT DURBAN ROAD, LEFT CALEDON, RIGHT CHURCH STREET, LEFT INTO OLD MAMRE/DARLING STREET, LEFT MALMESBURY ROAD TO TERMINUS. Q) MALMESBURY - DARLING ***** DEPART FROM TERMINUS TO MALMESBURY RIGHT DARLING/OLD MAMRE INTO RIGHT CHURCH STREET LEFT CALEDON, RIGHT DURBAN ROAD, RIGHT 17TH AVENUE DARLING TERMINUS. MALMESBURY - CAPE TOWN **************** NOT MORE THAN 15 RESIDENTS OF MALMESBURY AND KALBASKRAAL AND RESIDENTS OF MALMESBURY, ABBOTSDALE, KALBASKRAAL AND VAN SCHOORSDRIF - EMPLOYED OR AT SCHOOL IN CAPE TOWN AND VICINITY - BETWEEN WESBANK, MALMESBURY AND THE STATION DECK, CAPE TOWN VIA - THE SAME ROUTE. ABBOTSDALE - CAPE TOWN FROM MALMESBURY ALONG NATIONAL ROAD, AS FAR AS ROAD LEADING TO ABBOTSDALE, THEN THROUGH ABBOTSDALE AND KALBASKRAAL BACK INTO AND ALONG THE NATIONAL ROAD, TYGERVALLEY ROAD, KOEBERG ROAD, THROUGH MILNERTON AND BROOKLYN INTO MAITLAND THEN VIA VOORTREKKER ROAD, ALBERT ROAD, RUSSEL STREET, SIR LOWRY ROAD AND PIROW STREET, TO TERMINAL POINT ON THE CAPE TOWN STATION DECK. RETURNING VIA THE SAME ROUTE AS FAR AS THE TERMINAL POINT IN ABBOTSDALE, THEN BACK ONTO AND ALONG THE OLD CAPE TOWN/MALMESBURY ROAD INTO MALMESBURY. PHILADELPHIA - CAPE TOWN ***** FROM MALMESBURY ALONG THE OLD MALMESBURY/CAPE TOWN ROAD AS FAR AS THE ROAD LEADING INTO ABBOTSDALE - RETURNING TO MALMESBURY VIA THE SAME ROUTE AND THEN VIA NATIONAL ROAD, THROUGH PHILADELPHIA TO VAN SCHOORSDRIFT, THEN VIA STEELWATER AND KALKFONTEIN, BACK ONTO AND ALONG THE NATIONAL ROAD AND KOEBERG ROAD, THROUGH MILNERTON INTO MAITLAND, THEN VIA VOORTREKKER ROAD, ALBERT ROAD, RUSSEL STREET, SIR LOWRY ROAD AND PIROW STREET TO TERMINAL

POINT ON THE CAPE TOWN STATION DECK. RETURNING VIA THE SAME ROUTE AS FAR AS THE TERMINAL POINT IN ABBOTSDALE THEN BACK ONTO AND ALONG THE NATIONAL ROAD INTO MALMESBURY. KALBASKRAAL - CAPE TOWN ***** FROM MALMESBURY ALONG OLD MALMESBURY/CAPE TOWN ROAD INTO ABBOTSDALE THEN RETURNING TO AND ALONG SAME ROAD THROUGH KALBASKRAAL ONTO AND ALONG THE NATIONAL ROAD, TIGERVALLEY ROAD AND KOEBERG ROAD, THROUGH MILNERTON INTO MAITLAND THEN VIA VOORTREKKER ROAD, ALBERT ROAD, RUSSEL STREET, SIR LOWRY ROAD, PIROW STREET TO TERMINAL POINT ON THE CAPE TOWN STATION DECK. RETURNING VIA THE SAME ROUTE. MALMESBURY - CAPE TOWN (NATIONAL ROAD) ***** FROM MALMESBURY ALONG NATIONAL ROAD AND KOEBERG ROAD, THROUGH MILNERTON INTO MAITLAND THEN VIA VOORTREKKER ROAD, ALBERT ROAD, RUSSEL STREET, SIR LOWRY ROAD, PIROW STREET TO TERMINAL POINT ON THE CAPE TOWN STATION DECK. RETURN VIA THE SAME ROUTE. MAMRE - CAPE TOWN (VIA PELLA) -***** FROM MAMRE VIA MAMRE LOCAL ROAD, DARLING ROAD AND MISSION ROAD TO PELLA, BACK ONTO AND ALONG THE DARLING ROAD AND CAPE TOWN/MALMESBURY NATIONAL ROAD, ALONG NATIONAL ROAD AND KOEBERG ROAD THROUGH POTSDAM, KILLARNEY, MILNERTON AND BROOKLYN ONTO VOORTREKKER ROAD, NEWMARKET STREET, RUSSEL STREET, SIR LOWRY ROAD, PIROW STREET, OVER PIROW BRIDGE TO TERMINAL POINT ON CAPE TOWN STATION DECK. RETURN VIA THE SAME ROUTE. MAMRE - CAPE TOWN VIA PELLA, PAARL/CAPE TOWN AND MALMESBURY/CAPE TOWN NATIONAL ROAD: ** FROM MAMRE VIA LOCAL ROAD, DARLING ROAD AND MISSION ROAD INTO PELLA, THEN VIA DARLING ROAD, MALMESBURY/CAPE TOWN NATIONAL ROAD, PAARL/CAPE TOWN NATIONAL ROAD, KOEBERG ROAD, VOORTREKKER ROAD, ALBERT ROAD, NEWMARKET STREET, RUSSEL STREET, SIR LOWRY ROAD, PIROW STREET OVER PIROW BRIDGE TO CAPE TOWN STATION DECK. RETURN VIA THE SAME ROUTE. MAMRE - CAPE TOWN (VIA MELKBOSSTRAND) ***** FROM MAMRE VIA MAMRE LOCAL ROAD AND DARLING ROAD TO ITS INTERSECTION WITH CAPE TOWN/DARLING ROAD, ALONG MELKBOSSTRAND/DARLING ROAD TO MELKBOSSTRAND, THEN ALONG THE COAST ROAD TO BLOUBERGSTRAND, THEN VIA KILLARNEY, MILNERTON AND BROOKLYN ONTO VOORTREKKER ROAD AT MAITLAND, CONTINUING ALONG VOORTREKKER ROAD, ALBERT ROAD, NEWMARKET STREET, RUSSEL STREET, SIR LOWRY ROAD, PIROW STREET OVER PIROW BRIDGE TO TERMINAL POINT ON THE CAPE TOWN STATION DECK. RETURN VIA THE SAME ROUTE. MAMRE - CAPE TOWN (VIA DASSENBERG, CHATSWORTH AND ADDERLEY ROAD) FROM MAMRE VIA SAXONWORLD, CHATSWORTH AND DASSENBERG ONTO NATIONAL ROAD, THEN VIA PHILADELPHIA, ADDERLEY ROAD, DURBANVILLE, BELLVILLE, VOORTREKKER ROAD, ALBERT ROAD, NEWMARKET STREET, RUSSEL STREET, SIR LOWRY ROAD, PIROW STREET OVER PIROW BRIDGE TO TERMINAL POINT ON THE CAPE TOWN STATION DECK. RETURN VIA THE SAME ROUTE. DARLING - MAMRE - CAPE TOWN (VIA PAARDEN EILAND) FROM TERMINAL POINT AT THE ENTRANCE TO THE TOWNSHIP AT DARLING, THROUGH MAMRE ALONG DARLING ROAD TO ITS JUNCTION WITH THE MALMESBURY/CAPE TOWN

No. 35418 557

NATIONAL ROAD, THEN VIA POTSDAM, KILLARNEY, MILNERTON, KOEBERG ROAD, WYATT STREET (PAARDEN EILAND) SECTION STREET, MARINE DRIVE, TABLE BAY BOULEVARD (WOODSTOCK), LOWER CHURCH STREET, NEW MARKET STREET, RUSSEL STREET, SIR LOWRY ROAD, PIROW STREET, PIROW BRIDGE TO TERMINAL POINT ON CAPE TOWN STATION DECK. RETURN VIA THE SAME ROUTE. NYANGA/GUGULETU TO CALTEX REFINERY/POTSDAM FROM NYANGA TERMINUS VIA GUGULETU AND ROADS NY6 AND NY1 TO KLIPFONTEIN ROAD THEN VIA: (A) VANGUARD DRIVE (AND LANGA) AND GUNNERS CIRCLE; AND/OR (B) NYANGA WEST ROAD, BOUNDARY ROAD, VANGUARD DRIVE, MALMESBURY NATIONAL ROAD TO CALTEX (AFRICA) LIMITED REFINERY AND POTSDAM AND RETURN VIA THE SAME ROUTE. MFULENI TO KUILS RIVER STATION VIA BLACKHEATH STATION: ROUTE A:- FROM MFULENI TOWNSHIP VIA UNNAMED ACCESS ROAD. FROM TOWNSHIP, UNNAMED ROAD, UNNAMED ROAD, UNNAMED ROAD, UNNAMED ROAD, UNNAMED ROAD, UNNAMED ROAD, MAIN ROAD, CAMPAGNE STREET, FABRIEK STREET, UNNAMED ROAD, SAMMY ROAD, STATION ROAD. RETURN VIA THE SAME ROUTE. ROUTE B - MFULENI TO KUILS RIVER STATION VIA NOOIENSFONTEIN ROAD - FROM MFULENI TOWNSHIPS VIA UNNAMED ROAD. FROM TOWNSHIPS, UNNAMED ROAD, NOOIENSFONTEIN ROAD, RAILWAY BRIDGE, DE KUILERN STREET, MURRAY STREET, UNNAMED ROAD, SAMMY ROAD, STATION ROAD. RETURN VIA THE SAME ROUTE. ROUTE C: - MFULENI - NYANGA AND GUGULETU - FROM MFULENI VIA UNNAMED ROAD, THEN ALONG OLD STRAND - CAPE TOWN ROAD TO ITS JUNCTION WITH NATIONAL ROAD N2 AT SWARTKLIP JUNCTION. THEN VIA NATIONAL ROAD N2 AS FAR AS BORCHARDS QUARRY ROAD. THEN ALONG BORCHARDS QUARRY ROAD, NY108, OWEN DRIVE, MILLERS STREET, ZWELITSHA DRIVE, SITHANDATU AVENUE, TERMINUS STREET, NY78, NY1, NY109 TO TERMINUS AT HEIDEVELD STATION. RETURN JOURNEY VIA THE SAME ROUTE. ROUTE D - MFULENI - FAURE - FROM MFULENI VIA UNNAMED ROAD THEN ALONG OLD CAPE TOWN - STRAND ROAD AS FAR AS FAURE. RETURN VIA THE SAME ROUTE. KHAYELITSHA - SOMERSET WEST FROM KHAYELITSHA BUS TERMINUS VIA KHAYELITSHA, LINK ROAD TO SITE C (SITE SERVICE CAMP), THROUGH SITE C TO SWARTKLIP ROAD, RIGHT ONTO KUILS RIVER FREEWAY, ONTO N2 TOWARDS SOMERSET WEST, LEFT R44, RIGHT MAIN ROAD, RIGHT CHURCH STREET TO SOMERSET WEST BUS TERMINUS. RETURN OVER THE REVERSE OF THE ABOUT ROUTE. ATLANTIS ****** A) ATLANTIS - SAXONSEA (INTERNAL) FROM C/O STARKE AND C. UYS VIA C UYS, KERRIA STREET, GARDENIA STREET, OVER CHAREL UYS STREET INTO GARDENIA STREET, GROSVENORE, PALMER, MEERMIN, REYGERSDAL, CHAREL UYS, SAMPSON RIGHT AROUND WESFLEUR, ANNA LANE VIA GROSVENOR TO SAXONSEA TERMINUS AND RETURN. B) ATLANTIS - CNR HEIN AND KLIPFONTEIN ROAD, CAPE TOWN METROPOLITAN AREA ** DEPART SAXONSEA TERMINUS, GROSVENOR, ANNA LANE, BRUTUS, CHAREL UYS, REYGERSDAL, MEERMIN, PALMER AVENUE, GROSVENOR INTO GARDENIA, KERRIA,

CHAREL

UYS, DASSENBERG DRIVE, WESTCOAST ROAD, BLAAUWBERG (VIA TABLE VIEW SHOPPING CENTRE), KOEBERG ROAD, (VIA KILLARNEY TERMINUS), MONTAGUE DRIVE, BOSMANDAM ROAD, N7, VANGUARD DRIVE, KLIPFONTEIN ROAD, HEINS ROAD, LANSDOWNE ROAD, OTTERY ROAD, LONEDOWN ROAD, STONELANDS ROADS, SURREN ROAD, HANOVER PARK TERMINUS AND RETURN. C) ATLANTIS (WESFLEUR) - MAMRE AND RETURN FROM A.D.E. VIA WILLIAM GOURLAY, CHARLES PIERS, NIEL HARE ROAD, JOHN VAN NIEKERK STREET, CHAREL UYS DRIVE, CHRISTOPHER STARKE, CHAREL UYS DRIVE, OLD MAMRE/DARLING ROAD, MAMRE MAIN ROAD, AROUND TRAFFIC CIRCLE, ENON ROAD, PARADISE ROAD, SILVERSTREAM ROAD, TO CNR. OLD MAMRE/DARLING ROAD AND RETURN. D) ATLANTIS (WESFLEUR) - MALMESBURY AND RETURN FROM A.D.E. VIA WILLIAM GOURLAY, CHARLES PIERS, NIEL HARE ROAD, JOHN VAN NIEKERK STREET, CHAREL UYS, JOHAN VAN NIEKERK STREET, CHRISTOPHER STARKE, CHAREL UYS, MELKBOS STREET (ATLANTIS INDUSTRIA), KLEIN DASSENBERG DRIVE, Ν7 TOWARDS KALBASKRAAL ROAD, ONTO KALBASKRAAL ROAD, N7, ABBOTSDALE ROAD, DISIA STREET, ACACIA STREET, JAKARANDA STREET, ACRELAAN, FRAISIA STREET, GARDENIA STREET, HIVICUS STREET, LEEUBEKKIE STREET, HANEKOM STREET, GARDENIA STREET, IRIS STREET, JAKARANDA STREET, ZAMIA STRAAT, MALMESBURY TERMINUS AND RETURN. TO AND FROM MITCHELLS PLAIN ***** A) MITCHELLS PLAIN - NYANGA STATION FROM THE TERMINUS IN MITCHELLS PLAIN (TOWN CENTRE), EISLEBEN ROAD OR WELTEVREDEN ROAD, LANSDOWNE ROAD, DUINEFONTEIN ROAD, NYANGA STATION AND RETURN. B) MITCHELLS PLAIN - MANNENBERG TERMINUS MITCHELLS PLAIN TERMINUS (TOWN CENTRE), EISLEBEN ROAD OR WELTEVREDEN ROAD. LANSDOWNE ROAD, VYGEKRAAL STREET, MANENBERG TERMINUS AND RETURN. C) MITCHELLS PLAIN - BLUE WATERS HOLIDAY RESORT ***** FROM TERMINUS IN MITCHELLS PLAIN (TOWN CENTRE), VIA SWARTKLIP ROAD TO THE MUNICIPAL OFFICE IN BLUE WATERS HOLIDAY RESORT AND RETURN. D) MITCHELLS PLAIN - SWARTKLIP INDUSTRIA FROM TERMINUS IN MITCHELLS PLAIN (TOWN CENTRE) VIA MORGENSTER TO THE TERMINUS AT SWARTKLIP INDUSTRIA AREA AND RETURN. E) MITCHELLS PLAIN - CROSSROADS ***** FROM TERMINUS IN MITCHELLS PLAIN (TOWN CENTRE) VIA EISLEBEN ROAD TO TERMINUS IN CROSSROADS AND RETURN. F) MITCHELLS PLAIN TERMINUS - MITCHELLS PLAIN RAILWAY STATION BETWEEN TERMINUS IN MITCHELLS PLAIN (TOWN CENTRE) AND THE RAILWAY STATION IN MITCHELLS PLAIN AND RETURN. G) MITCHELLS PLAIN INTERNAL ROUTE

LENTEGEUR STATION BUS TERMINUS, LAVENDER ROAD, MERRYDALE ROAD, SNAPDRAGON ROAD, EISLEBEN ROAD, EROS WAY, MITCHELL AVENUE, MORGENSTER ROAD, WESTGATE MALL, MORGENSTER ROAD, DAGBREEK STREET, PARK ROAD, THE CEDARS, WELTEVREDEN, SPINE ROAD, CARAVELLE ROAD, MERRYDALE ROAD, SPINE ROAD, KATDORING STREET 6TH AVENUE 7TH AVENUE, TOWN CENTRE TERMINUS AND RETURN. H) STRANDFONTEIN - BUCK ROAD TERMINUS FROM STRANDFONTEIN (SUBURB OF MITCHELLS PLAIN) VIA STRANDFONTEIN ROAD, FIFTH AVENUE TO BUCK ROAD TERMINUS AND RETURN. I) STRANDFONTEIN - HANOVER PARK TERMINUS FROM STRANDFONTEIN (SUBURB OF MITCHELLS PLAIN) VIA STRANDFONTEIN ROAD, WETTON CIRCLE, LANSDOWNE ROAD TO HANOVER PARK TERMINUS AND RETURN TO STRANDFONTEIN. J) STRANDFONTEIN - MUIZENBERG ************************ FROM STRANDFONTEIN (SUBURB OF MITCHELLS PLAIN) VIA BADEN POWELL DRIVE, ROYAL ROAD, BEACH ROAD TO ATLANTIC ROAD TERMINUS, MUIZENBERG AND RETURN VIA THE SAME ROUTE. K) MITCHELLS PLAIN - ATHLONE INDUSTRIA FROM MITCHELLS PLAIN (TOWN CENTRE) VIA WELTEVREDEN ROAD, LANSDOWNE ROAD, VANGUARD DRIVE, NEW TURFHALL ROAD, DAVID STREET, NOLL STREET, ANGELA STREET AND CLAUDE STREET TO ATHLONE INDUSTRIA AND RETURN VIA THE SAME ROUTE. THE FOLLOWING CONDITIONS ARE IMPOSED ON THIS OPERATING LICENCE IN RESPECT OF SCHEDULED BUS SERVICES. THE OPERATING LICENCE IS ISSUED FOR A PERIOD OF FIVE YEARS OR UNTIL THE CURRENT INTERIM CONTRACT IS REPLACED BY A NEGOTIATED CONTRACT (ENTERED INTO BETWEEN THE CITY OF CAPE TOWN AND THE GOLDEN ARROW BUS SERVICES) AS CONTEMPLATED IN SECTION 41 OF THE NATIONAL LAND TRANSPORT ACT (ACT 5 OF 2009), WHICHEVER OCCURS FIRST. WHERE THE INTERIM CONTRACT BETWEEN THE PROVINCIAL GOVERNMENT AND THE OPERATING LICENCE HOLDER (INCLUDING ALL ADDENDUMS TO THIS CONTRACT) IS TERMINATED, THE OPERATING LICENCE WILL BE CANCELLED SUMMARILY. WHERE THE INTERIM CONTRACT IS AMENDED SO AS TO CHANGE THE AUTHORITY CONVEYED BY THE OPERATING LICENCE, OR TO EXTEND THE DURATION OF THE CONTRACT, THE PROVINCIAL REGULATORY ENTITY MUST AMEND THE OPERATING LICENCE ACCORDINGLY. THE SERVICE TO WHICH THE OPERATING LICENCE RELATES MUST BE PROVIDED IN ACCORDANCE WITH THE VEHICLE OPERATOR AGREEMENT ENTERED INTO BETWEEN THE PROVINCIAL GOVERNMENT AND THE OPERATING LICENCE HOLDER. CHARTER SERVICE ********* 1.FROM POINTS WITHIN A RADIUS OF 20 KM FROM THE OPERATOR'S PLACE OF BUSINESS AT CHRISTOPHER STARK ROAD, ATLANTIS TO PLACES SITUATED WITHIN AN AREA WITH A RADIUS OF 240 KILOMETRES AND RETURN. 2.FROM POINTS WITHIN A RADIUS OF 67 KM FROM THE OPERATOR'S PLACE OF BUSINESS AT 103 BOFORS CIRCLE, EPPING INDUSTRIA TO PLACES SITUATED WITHIN AN AREA WITH A RADIUS OF 240 KILOMETRES AND RETURN. 3.FROM POINTS WITHIN THE MAGISTERIAL DISTRICTS OF BELLVILLE, CAPE TOWN, SIMONSTOWN, WYNBERG, GOODWOOD, KUILS RIVER AND BRACKENFELL TO PLACES SITUATED WITHIN AN AREA WITH A RADIUS OF 240 KILOMETRES AND RETURN

4. FROM POINTS WITHIN A RADIUS OF 20KM FROM MAMRE TO PLACES SITUATED WITHIN AN AREA WITH A RADIUS OF 240 KILOMETRES AND RETURN. CONVEYANCE BY TENDER OR CONTRACT: CONVEYANCE UNDERTAKEN AS AND WHEN REQUIRED - THE CONVEYANCE BY CONTRACT OR AGREEMENT WITH ANY INDUSTRIAL OR COMMERCIAL CONCERN ON THE FOLLOWING ROUTES: WITHIN THE MAGISTERIAL DISTRICT OF THE CAPE, BELLVILLE, WYNBERG, (A) GOODWOOD, KUILS RIVER AND SIMONSTOWN OF THE EMPLOYEES IN THE EMPLOY OF SUCH CONCERN BETWEEN RESIDENTIAL AREA AND PLACE OF EMPLOYMENT WITHIN THE MAGISTERIAL DISTRICTS OF THE CAPE, BELLVILLE, WYNBERG, GOODWOOD, KUILS RIVER AND SIMONSTOWN ALONG ANY EXISTING BUS ROUTE OPERATED BY THE HOLDER OR ALONG ANY COMBINATION OF SUCH ROUTES WITH A DEVIATION FROM OR TO POINTS SITUATED ON EXISTING BUS ROUTES TO OR FROM POINTS SITUATED WITHIN A RADTUS OF 3 KM FROM SUCH ROUTES AND RETURN. TIMETABLE: AS AND WHEN REQUIRED. SCALE OF CHARGES: AS CONTRACTED (B) PERSONS ATTENDING SOCIAL FUNCTIONS OR OTHER PLACES OF AMUSEMENT OR SIGHTSEEING TOURS TO PLACES OF INTEREST OR ATTENDING PICNICS AND SPORTS. FROM ANY PLACE SITUATED NOT MORE THAN 2KM FROM ANY OTHER PLACE SITUATED NOT MORE THAN 2 KM FROM AN EXISTING AUTHORISED ROUTE OF THE HOLDER. (C) PERSONS ATTENDING HOSPITALS OR CLINICS FOR THE PURPOSE OF RECEIVING MEDICAL TREATMENT OR UNDERGOING MEDICAL EXAMINATIONS FROM ANY PLACE SITUATED NOT MORE THAN 2 KM FROM ANY EXISTING AUTHORISED ROUTE OR THE HOLDER TO HOSPITALS OR CLINICS SITUATED NOT MORE THAN 2KM FROM AN EXISTING AUTHORISED ROUTE OF THE HOLDER AND RETURN. GENERIC CONDITIONS IMPOSED ON THIS OPERATING LICENCE IN TERMS OF SECTION 57(5) OF THE NLTA 5/2009: A).THAT THE SERVICE AUTHORIZED BY THE OPERATING LICENCE IS PROVIDED WITH Ά VEHICLE THAT IS AT ALL TIMES COMPLIANT WITH THE CONDITIONS OF THE NATIONAL ROAD TRAFFIC ACT (93 OF 1996) AND THE NATIONAL LAND TRANSPORT ACT (ACT 5 OF 2009). B).THAT THE SERVICE AUTHORIZED BY THE OPERATING LICENCES IS AT ALL TIMES PROVIDED IN A MANNER THAT IS SAFE FOR PASSENGERS AND THAT PASSENGERS ARE AT ALL TIMES TREATED WITH RESPECT AND DIGNITY. C).THAT THE OPERATING LICENCE ONLY BE USED IN RESPECT OF THE VEHICLE SPECIFIED THEREIN. D).THE OPERATOR MUST ENSURE THAT THE DRIVER OF THE VEHICLE SPECIFIED IN THE OPERATING LICENCE IS PROPERLY LICENCED AND HOLD THE REQUIRED PROFESSIONAL DRIVING PERMIT (PRDP). E).THAT THE OPERATOR AND HIS OR HER AUTHORISED EMPLOYEES ALWAYS MAINTAIN GOOD RELATIONS WITH THE GOVERNMENT DEPARTMENTS. F). THE OPERATOR OR HIS OR HER AUTHORISED EMPLOYEES MAY NOT THREATEN OR INTIMIDATE ANY PERSON OR FELLOW OPERATORS. G).WHERE THE OPERATOR OR HIS OR HER AUTHORISED EMPLOYEES IS INVOLVED IN

VIOLENT CONFRONTATIONS, THE OPERATING LICENCE WILL BE SUMMARILY CANCELLED USING THE PROVISIONS OF SECTION 79 OF THE NLTA. H).THE OPERATOR AND HIS OR HER AUTHORISED EMPLOYEES MAY NOT DISRUPT ANY GOVERNMENT MEETINGS. I).THE VEHICLE SPECIFIED IN THIS OPERATING LICENCE IS REGISTERED IN THE NAME OF THE OPERATING LICENCE HOLDER J).A DUPLICATE ORIGINAL OPERATING LICENCE MARKED "FOR THE FILE" HAS BEEN ISSUED FOR THE SAME VEHICLE. THE SERIAL NUMBER OF THIS FACE VALUE DOCUMENT IS 3440602. THIS DUPLICATE DOCUMENT MUST BE KEPT IN A SAFE PLACE BY THE OPERATOR (NOT IN THE VEHICLE) AND CANNOT BE USED TO PROVIDE ANY FORM OF PUBLIC TRANSPORT SERVICE. K.WHERE THE ORIGINAL OPERATING LICENCE "MARKED FOR THE VEHICLE" IS LOST OR DAMAGED, THE HOLDER MUST IMMEDIATELY APPLY FOR A DUPLICATE OPERATING LICENCE. THE DUPLICATE ORIGINAL OPERATING LICENCE MARKED "FOR THE FILE" MAY HOWEVER BE USED BY THE OPERATOR DURING COURT CASES TO SHOW THAT THE VEHICLE IS LINKED TO A VALID OPERATING LICENCE. L).WHERE THE DUPLICATE ORIGINAL OPERATING LICENCE MARKED "FOR THE FILE" IS USED TO PROVIDE A PUBLIC TRANSPORT SERVICE WITH A VEHICLE NOT SPECIFIED THEREIN (DIFFERENT REGISTRATION, CHASSIS OR ENGINE NUMBER), THE OPERATING LICENCE WILL BE SUMMARILY WITHDRAWN USING THE PROVISIONS OF SECTION 79 OF THE NATIONAL LAND TRANSPORT ACT (ACT NO.5 OF 2009). IN SUCH CASES, THE OPERATOR WILL HAVE TO SURRENDER BOTH ORIGINAL OPERATING LICENCES AS WELL AS DISTINGUISHING MARKS RELATING TO THE SERVICE. OP.8246978. (2) G.A.B.S. (PTY) LTD ID NO 920123407. (3) DISTRICT: GANYESA. POSTAL ADDRESS: P.O. BOX 1795, CAPE TOWN, 8000. (4) NEW APPLICATION. (5) 1 X 91 PASSENGERS. (6) THE CONVEYANCE OF OTHER. (7) AUTHORITY: BUS ROUTES: ******** PASSENGERS AND THEIR PERSONAL EFFECTS, LUGGAGE AND PARCELS WITHIN THE MAGISTERIAL DISTRICTS OF THE CAPE, WYNBERG, BELLVILLE, SIMONSTOWN, GOODWOOD AND KUILSRIVER AND PASSENGERS AND THEIR PERSONAL EFFECTS, LUGGAGE AND PARCELS OVER THE FOLLOWING ROUTES CITY - BLOUBERG - MELKBOSSTRAND - FROM RIEBEECK STREET, ADDERLEY STREET, HEERENGRACHT, HERTZOG BOULEVARD, PIROW STREET, NATIONAL ROAD, MARINE DRIVE. PAARDEN ISLAND ROAD, CARLISLE STREET, NEPTUNE STREET, SERVICE ROAD, SECTION STREET, KOEBERG ROAD TO KILLARNEY, THEN BLOUBERG MAIN ROAD, OTTO DU PLESSIS DRIVE, SIR DAVID BAIRD DRIVE, BLOUBERG, THEN ALONG SIR BAIRD DRIVE, OTTO DU PLESSIS DRIVE, 11TH AVENUE (MELKBOSSTRAND), MOSTERT STREET, TO TERMINUS ΤN 6TH AVENUE: RETURNING VIA 6TH AVENUE, OTTO DU PLESSIS DRIVE, THEN SAME ROUTE AS FAR AS HEERENGRACHT, HANS STRIJDOM AVENUE, LONG STREET TO RIEBEECK STREET. SCOTTSDENE (KRAAIFONTEIN) - HOCROFT FARM - DURBANVILLE

FROM SCOTTSDENE (KRAAIFONTEIN) ALONG THE OLD PAARL ROAD LEFT INTO AND ALONG THE FISANTEKRAAL - AGTER PAARL ROAD THEN LEFT INTO AND ALONG THE MALMESBURY - DURBANVILLE ROAD TO A TERMINAL POINT IN DURBANVILLE. RETURN VIA THE SAME ROUTE. BELLVILLE STATION - KRAAIFONTEIN - SCOTTSDENE AND DE NOVO FROM BLANCKENBERG STREET AND/OR CHARL MALAN STREET ALONG RAILWAY STREET, WILSHAMER STREET, CHARL MALAN STREET, DURBAN STREET, VOORTREKKER ROAD, OLD PAARL ROAD, AS FAR AS DE NOVO - RETURNING VIA OLD PAARL ROAD, VOORTREKKER ROAD, DURBAN STREET, RAILWAY STREET, BLANCKENBERG STREET AND WILSHAMMER STREET TO CHARL MALAN STREET. BELLVILLE STATION - BLACKHEATH - LAYMORE FARM FROM BELLVILLE STATION, VIA SOUTH STREET, BLANCKENBERG STREET, WILSHAMMER STREET, CHARL MALAN STREET, VOORTREKKER ROAD, STRAND ROAD, STATION ROAD TO KUILS RIVER STATION, RETURNING TO STRAND ROAD AND CONTINUING AS FAR AS: A. JUNCTION OF WIMBLEDON ROAD, THEN ALONG WIMBLEDON ROAD TO B.M.C. MOTOR COMPANY WORKS, RETURNING VIA SAME ROUTE TO BELLVILLE STATION. B. LAYMORE FARM, RETURNING VIA SAME ROUTE TO BELLVILLE STATION. EERSTE RIVER - KLEINVLEI FROM EERSTE RIVER STATION VIA THE STRAND ROAD THEN ALONG KLEINVLEI STREET AND KEEROM STREET TO A POINT AT THE END OF THE EXISTING KEEROM STREET NEAR ITS INTERSECTION WITH PROTEA AVENUE. RETURN VIA THE SAME ROUTE TO EERSTE RIVER STATION. MOWBRAY - CALTEX REFINERY - POTSDAM FROM MOWBRAY VIA DURBAN ROAD, KLIPFONTEIN ROAD, ATHLONE, KLIPFONTEIN ROAD, VANGUARD DRIVE, GUNNERS CIRCLE, VANGUARD DRIVE AND BOUNDARY ROAD AND MALMESBURY NATIONAL ROAD (N7), TO CALTEX (AFRICA) LIMITED REFINERY AND POTSDAM. KILLARNEY - NUCLEAR POWER STATION AT DUINEFONTEIN FROM THE CAMBRIDGE HOTEL, MILNERTON VIA KOEBERG ROAD TO KILLARNEY THEN VIA BLOUBERG MAIN ROAD, OTTO DU PLESSIS DRIVE, SIR DAVID BAIRD DRIVE, BLOUBERG THEN ALONG SIR DAVID BAIRD DRIVE, OTTO DU PLESSIS DRIVE, 11TH AVENUE (MELKBOSSTRAND) MOSTERT STREET AS FAR AS MELKBOSSTRAND TERMINUS IN 6TH AVENUE THEN ALONG THE DUINEFONTEIN ROAD AS FAR AS THE NUCLEAR POWER STATION AT DUINEFONTEIN. RETURN VIA THE SAME ROUTE. HANOVER PARK - FIRGROVE (DIRECT) ***** FROM FIRGROVE STATION ROAD, INTO VOORTREKKER ROAD PASS FAURE STATION, LEFT INTO THE STELLENBOSCH NATIONAL ROAD, RIGHT INTO OLD STRAND ROAD, LEFT INTO THE KUILS RIVER NATIONAL ROAD, RIGHT INTO THE SWARTKLIP ROAD, OVER THE RAILWAY CROSSING TO CROSSROADS AT PHILIPPI. ALONG LANSDOWNE ROAD INTO HANOVER PARK AVENUE, SURRAN ROAD, STONELANDS ROAD, LONSTON ROAD, TO A

TERMINAL POINT IN LANSPORT ROAD, HANOVER PARK TERMINUS. RETURN VIA THE SAME ROUTE. FIRGROVE - HANOVER PARK (VIA COAST ROAD) ************************************ FROM FIRGROVE STATION VIA OLD STRAND ROAD LEFT INTO AND ALONG STELLENBOSCH ROAD OVER NATIONAL ROAD (N2) BRIDGE INTO THE COASTAL ROAD (BADEN POWELL DRIVE) RIGHT INTO AND ALONG SWARTKLIP ROAD LEFT INTO LANSDOWNE ROAD RIGHT INTO HEIN ROAD LEFT INTO LANSDOWNE ROAD AS FAR AS HANOVER PARK TERMINUS. RETURN VIA THE SAME ROUTE. DASSENBERG - KILLARNEY FROM DASSENBERG - SIDING AND CHATSWORTH ALONG THE LOCAL ROAD TO ITS INTERSECTION WITH CAPE TOWN/MALMESBURY NATIONAL ROAD (N7) ALONG THE NATIONAL ROAD TO ITS INTERSECTION WITHIN THE ROAD LEADING TO POTSDAM. THROUGH POTSDAM TO AN INTERCHANGE POINT AT KILLARNEY. RETURN VIA SAME ROUTE. KILLARNEY - HANOVER PARK ******************** FROM KILLARNEY VIA KOEBERG ROAD, PLATTERKLOOF ROAD, MALMESBURY NATIONAL ROAD (N7), VANGUARD DRIVE, HEIN ROAD AND LANSDOWNE ROAD TO HANOVER PARK TERMINUS. RETURN VIA SAME ROUTE. DASSENBERG SIDING - CAPE TOWN VIA NATIONAL ROAD FROM DASSENBERG SIDING VIA CHATSWORTH AND GROENRIVIER ONTO AND ALONG THE NATIONAL ROAD (N7), KOEBERG ROAD, VOORTREKKER ROAD, ALBERT ROAD, RUSSEL STREET, SIR LOWRY ROAD, PIROW STREET OVER PIROW BRIDGE TO TERMINAL POINT ON THE CAPE TOWN GOLDEN ACRE. RETURN VIA THE SAME ROUTE, SUBJECT TO THE CONDITION THAT ON THE FORWARD JOURNEY TO CAPE TOWN NO PASSENGERS BE PICKED UP ALONG THE NATIONAL ROAD (N7) AND ON THE RETURN JOURNEY FROM CAPE TOWN NO PASSENGERS BE SET DOWN ALONG THE NATIONAL ROAD (N7). MALMESBURY ROUTE DESCRIPTION: ********* A) MALMESBURY VIA ABBOTSDALE/KILLARNEY - CAPE TOWN DEPART MALMESBURY TERMINUS IN ZAMIA STREET, LEFT JAKARANDA, LEFT UNKNOWN STREET, LEFT IRIS, RIGHT GARDENIA, RIGHT HANEKOM, LEFT LEEUBEKKIE, LEFT HIVICUS, RIGHT GARDENIA, LEFT FRAISIA, LEFT ACRELAAN, RIGHT JAKARANDA, RIGHT ACACIA, LEFT DISIA, RIGHT ABBOTSDALE ROAD, LEFT N7, RIGHT POTSDAM, KOEBERG ROAD, (VIA KILLARNEY) KOEBERG ROAD, RIGHT VOORTREKKER ROAD, RIGHT AROUND SALT RIVER TRAFFIC CIRCLE INTO ALBERT ROAD, NEWMARKET ROAD, STRAND STREET EXT., LEFT BUITEKANT STREET TO CAPE TOWN, GOLDEN ACRE. B) CAPE TOWN - MALOMESBURY VIA KILLARNEY/ABBOTSDALE DEPART FROM CAPE GOLDEN ACRE, TO BUITEKANT STREET RIGHT STRAND STREET EXT, NEWMARKET ROAD, ALBERT ROAD, INTO SALT RIVER TRAFFIC CIRCLE ARUND LEFT VOORTREKKER ROAD, LEFT KOEBERG ROAD (VIA KILLARNEY) KOEBERG ROAD, POTSDAM, LEFT N7 RIGHT ABBOTDALE ROAD, LEFT DISIA, RIGHT ACACIA, LEFT JAKARANDA, LEFT ACRELAAN RIGHT FRAISIA RIGHT GARDENIA LEFT HIVICUS, RIGHT LEEUBEKKIE RIGHT HANEKOM LEFT GARDENIA, LEFT IRIS, RIGHT UNKNOWN STREET, RIGHT JAKARANDA, RIGHT ZAMIA STREET, TO MALMESBURY TERM. C) CAPE TOWN - WESBANK (MALMESBURY) VIA KILLARNEY/ABBOTSDALE

DEPART FROM CAPE TOWN TO BUITEKANT STREET RIGHT, RIGHT STRAND STREET EXT., NEWMARKET ROAD, ALBERT ROAD, INTO SALT RIVER TRAFFIC CIRCLE AROUND LEFT VOORTREKKER ROAD, LEFT KOEBERG (VIA KILLARNEY) KOEBERG ROAD, POTSDAM, LEFT N7 RIGHT ABBOTSDALE ROAD, LEFT DISIA, RIGHT ACACIA, LEFT JAKARANDA, LEFT ACRELAAN, RIGHT FRAISIA, RIGHT GARDENIA, LEFT HIVICUS, RIGHT LEEUBEKKIE, RIGHT HANEKOM, LEFT GARDENIA, LEFT IRIS, RIGHT UNKNOWN STREET, RIGHT JAKARANDA, RIGHT ZAMIA STREET, IN VIA MALMESBURY TERM VIA IRIS ROAD, ALPHA. RIGHT MYRTLE ROAD, RIGHT THEN WESTBANK PARKING AREA. D) WESBANK (MALMESBURY) - CAPE TOWN VIA ABBOTSDALE/KILLARNEY DEPART FROM WESBANK PARKING AREA, THEN LEFT MYRTLE ROAD, RIGHT ALPHA, IRIS ROAD VIA MALMESBURY TERMINUS IN ZAMIA STREET, LEFT JAKARANDA, LEFT UNKNOWN STREET, LEFT IRIS, RIGHT GARDENIA, RIGHT HANEKOM, LEFT LEEUBEKKIE, LEFT HIVICUS, RIGHT GARDENIA, LEFT FRAISIA, LEFT ACRELAAN, RIGHT JAKARANDA, RIGHT ACACIA, LEFT DISIA, RIGHT ABBOTSDALE ROAD, LEFT N7, RIGHT POTSDAM, KOEBERG ROAD, (VIA KILLLARNEY) KOEBERG ROAD, RIGHT VOORTREKKER ROAD, RIGHT AROUND SALT RIVER TRAFFIC CIRCLE INTO ALBERT ROAD, NEWMARKET ROAD, STRAND STREET EXT., LEFT BUITEKANT STREET TO CAPE TOWN GOLDEN ACRE. E) MALMESBURY - A.D.E. VIA ABBOTSDALE/KALBASKRAAL/ATLANTIS IND DEPART MALMESBURY TERMINUS IN ZAMIA STREET, LEFT JAKARANDA, LEFT UNKNOWN STREET, LEFT IRIS, RIGHT GARDENIA, RIGHT HANEKOM, LEFT LEEUBEKKIE, LEFT HIVICUS, RIGHT GARDENIA, LEFT FRAISIA, LEFT ACRELAAN, RIGHT JAKARANDA, RIGHT ACACIA, LEFT DISIA, RIGHT ABBOTSDALE ROAD, LEFT N7, LEFT INTO KALBASKRAAL ROAD, THEN RETURN VIA KALBASKRAAL ROAD TOWARDS N7, THEN TURN LEFT ONTO N7, RIGHT KLEIN DASSENBERG DRIVE, RIGHT MELKBOS (ATLANTIS IND), LEFT CHRISTOPHER STARKE, THEN ACROSS CHAREL UYS INTO CHRISTOPHER STARKE, LEFT JOHN VAN NIEKERK, THEN OVER CHAREL UYS INTO JOHAN VAN NIEKERK, THEN RIGHT NEIL HARE, RIGHT CHARLES PIERS, RIGHT VIA WILLIAM GOURLAY TO A.D.E. F) A.D.E. MALMESBURY VIA ATLANTIS IND/KALBASKRAAL/ABBOTSDALE DEPART FROM A.D.E. TO GOURLAY WILLIAM VIA LEFT CHARLES PIERS, LEFT NEIL HARE, THEN LEFT JOHN VAN NIEKERK, INTO CHAREL UYS, THEN OVER JOHAN VAN NIEKERK, CHRISTOPHER STARKE, INTO CHAREL UYS, THEN CHRISTOPHER STARKE, RIGHT (ATLANTIS IND) MELKBOS LEFT KLEIN DASSENBERG DRIVE, LEFT N7 ONTO TURN RIGHT N7 RIGHT TOWARDS KALBASKRAAL ROAD, VIA THEN RETURN RIGHT ABBOTSDALE ROAD, LEFT DISIA, RIGHT ACACIA, LEFT JAKARANDA, LEFT ACRELAAN, RIGHT FRAISIA, RIGHT GARDENIA, LEFT HIVICUS, RIGHT LEEUBEKKIE RIGHT HANEKOM, LEFT GARDENIA, LEFT IRIS, RIGHT UNKNOWN STREET, JAKARANDA, RIGHT ZAMIA STREET, TO MALMESBURY TERM. G) MALMESBURY VIA ABBOTSDALE/KALBASKRAAL/KILLARNEY - CAPE TOWN DEPART MALMESBURY TERMINUS IN ZAMIA STREET, LEFT JAKARANDA, LEFT UNKNOWN STREET, LEFT IRIS, RIGHT GARDENIA, RIGHT HANEKOM, GARDENIA, RIGHT HANEKOM. LEFT LEEUBEKKIE, LEFT HIVICUS, RIGHT GARDENIA, LEFT FRAISIA, LEFT ACRELAAN, RIGHT JAKARANDA, RIGHT ACACIA, LEFT DISIA, RIGHT ABBOTSDALE ROAD, LEFT Ν7, RIGHT POTSDAM, KOEBERG ROAD, (VIA KILLARNEY) KOEBERG ROAD, RIGHT

VOORTREKKER ROAD, RIGHT AROUND SALT RIVER TRAFFIC CIRCLE INTO ALBERT ROAD, NEWMARKET ROAD, STRAND STREET EXT., LEFT BUITEKANT STREET TO CAPE TOWN GOLDEN ACRE. H) CAPE TOWN - MALMESBURY VIA KILLARNEY / KALBASKRAAL / ABBOTSDALE DEPART FROM CAPE TOWN GOLDEN ACRE TO BUITEKANT STREET, RIGHT STRAND STREET, EXT NEWMARKET ROAD, ALBERT ROAD, INTO SALT RIVER TRAFFIC CIRCLE AROUND LEFT VOORTREKKER ROAD, LEFT KOEBERG ROAD, (VIA KILLARNEY) KOEBERG ROAD, POTSDAM LEFT N7 RIGHT ABBOTSDALE ROAD, LEFT DISIA LEFT JARKANDA, RIGHT ACRELAAN, RIGHT FRAISIA, RIGHT GARDENIA LEFT HIVICUS, RIGHT LEEUBEKKIE, RIGHT HANEKOM, LEFT GARDENIA, LEFT IRIS RIGHT UNKNOWN STREET, RIGHT JAKARANDA, RIGHT ZAMIA STREET, TO MALMESBURY TERM. I) MALMESBURY - PHILIDELHIA ********************** DEPART MALMESBURY TERMINUS VIA MALMESBURY MAIN ROAD, LEFT OLD MAMRE/DARLING ROAD, LEFT PHILAPDELPHIA ROAD TO PHILADELPHIA TERMINUS. J) PHILADELPHIA - MALMESBURY DEPART FROM RIGHT PHILAPDELPHIA ROAD TO PHILADELPHIA TERMINUS, RIGHT OLD MAMRE/DARLING ROAD, MALMESBURY TERMINUS VIA MALMESBURY MAIN ROAD. K) MALMESBURY - DASSENBERG VIA ABBOTSDALE/KALBASKRAAL DEPART MALMESBURY TERMINUS IN ZAMIA STREET, LEFT JAKARANDA, LEFT UNKNOWN STREET, LEFT IRIS, RIGHT GARDENIA, RIGHT HANEKOM, LEFT LEEUBEKKIE, LEFT HIVICUS, RIGHT GARDENIA, LEFT FRAISIA, LEFT ACRELAAN, RIGHT JAKARANDA, RIGHT ACACIA, LEFT DISIA, RIGHT ABBOTSDALE ROAD, RIGHT N7 LEFT DASSENBERG MAIN ROAD TO DASSENBERG TERMINUS L) DASSENBERG - MALMESBURY DEPART FROM DASSENBERG TERM TO DASSEBERG MAIN ROAD, RIGHT DARLING ROAD/OLD MAMRE INTO MALMESBURY ROAD, VIA MALMESBURY. M) MALMESBURY - DASSENBERG ***** DEPART MALMESBURY TERMINUS VIA MALMESBURY ROAD LEFT INTO OLD MAMRE/DARLING ROAD, LEFT DASSENBERG MAIN ROAD TO DASSENBERG TERMINUS. N) CHATSWORTH VIA DASSENBERG - MALMESBURY DEPART CHATSWORTH TERMINUS IN QUEENS ROAD, LEFT HUDSONSEN ROAD, RIGHT 1ST AVENUE, LEFT MALMESBURY ROAD, RIGHT LINKS, RIGHT MOUNTVIEW ROAD, RIGHT 2ND AVENUE, LEFT ABBOT STREET, RIGHT 5TH AVENUE INTO CHATSWORTH MAIN ROAD, LEFT DASSENBERG MAIN ROAD, LEFT N7, VIA MALMESBURY ROAD TO MALMESBURY TERMINUS. O) MALMESBURY - CHATSWORTH VIA DASSENBERG DEPART FROM MALMESBURY TERMINUS TO MALMESBURY ROAD VIA N7 RIGHT DASSENBERG MAIN ROAD, RIGHT CHARTWORTH MAIN ROAD, INTO 5TH AVENUE, LEFT ABBOT STREET, RIGHT 2ND AVENUE LEFT MOUNTVIEW ROAD LEFT LINKS, LEFT MALMESBURY ROAD,

RIGHT 1ST AVENUE, LEFT HUDSONSEN ROAD, RIGHT QUEENS ROAD, IN CHATWORTH TERM. P) DARLING - MALMESBURY ***************** DEPART DARLING TERMINUS IN 17TH AVENUE, LEFT DURBAN ROAD, LEFT CALEDON, RIGHT CHURCH STREET, LEFT INTO OLD MAMRE/DARLING STREET, LEFT MALMESBURY ROAD TO TERMINUS. Q) MALMESBURY - DARLING ****** DEPART FROM TERMINUS TO MALMESBURY RIGHT DARLING/OLD MAMRE INTO RIGHT CHURCH STREET LEFT CALEDON, RIGHT DURBAN ROAD, RIGHT 17TH AVENUE DARLING TERMINUS. MALMESBURY - CAPE TOWN ***** NOT MORE THAN 15 RESIDENTS OF MALMESBURY AND KALBASKRAAL AND RESIDENTS OF MALMESBURY, ABBOTSDALE, KALBASKRAAL AND VAN SCHOORSDRIF - EMPLOYED OR AT SCHOOL IN CAPE TOWN AND VICINITY - BETWEEN WESBANK, MALMESBURY AND THE STATION DECK, CAPE TOWN VIA - THE SAME ROUTE. ABBOTSDALE - CAPE TOWN ***** FROM MALMESBURY ALONG NATIONAL ROAD, AS FAR AS ROAD LEADING TO ABBOTSDALE, THEN THROUGH ABBOTSDALE AND KALBASKRAAL BACK INTO AND ALONG THE NATIONAL ROAD, TYGERVALLEY ROAD, KOEBERG ROAD, THROUGH MILNERTON AND BROOKLYN INTO MAITLAND THEN VIA VOORTREKKER ROAD, ALBERT ROAD, RUSSEL STREET, SIR LOWRY ROAD AND PIROW STREET, TO TERMINAL POINT ON THE CAPE TOWN STATION DECK. RETURNING VIA THE SAME ROUTE AS FAR AS THE TERMINAL POINT IN ABBOTSDALE, THEN BACK ONTO AND ALONG THE OLD CAPE TOWN/MALMESBURY ROAD INTO MALMESBURY. PHILADELPHIA - CAPE TOWN ****** FROM MALMESBURY ALONG THE OLD MALMESBURY/CAPE TOWN ROAD AS FAR AS THE ROAD LEADING INTO ABBOTSDALE - RETURNING TO MALMESBURY VIA THE SAME ROUTE AND THEN VIA NATIONAL ROAD, THROUGH PHILADELPHIA TO VAN SCHOORSDRIFT, THEN VTA STEELWATER AND KALKFONTEIN, BACK ONTO AND ALONG THE NATIONAL ROAD AND KOEBERG ROAD, THROUGH MILNERTON INTO MAITLAND, THEN VIA VOORTREKKER ROAD, ALBERT ROAD, RUSSEL STREET, SIR LOWRY ROAD AND PIROW STREET TO TERMINAL POINT ON THE CAPE TOWN STATION DECK. RETURNING VIA THE SAME ROUTE AS FAR AS THE TERMINAL POINT IN ABBOTSDALE THEN BACK ONTO AND ALONG THE NATIONAL ROAD INTO MALMESBURY. KALBASKRAAL - CAPE TOWN ****************** FROM MALMESBURY ALONG OLD MALMESBURY/CAPE TOWN ROAD INTO ABBOTSDALE THEN RETURNING TO AND ALONG SAME ROAD THROUGH KALBASKRAAL ONTO AND ALONG THE NATIONAL ROAD, TIGERVALLEY ROAD AND KOEBERG ROAD, THROUGH MILNERTON INTO MAITLAND THEN VIA VOORTREKKER ROAD, ALBERT ROAD, RUSSEL STREET, SIR LOWRY ROAD, PIROW STREET TO TERMINAL POINT ON THE CAPE TOWN STATION DECK. RETURNING VIA THE SAME ROUTE. MALMESBURY - CAPE TOWN (NATIONAL ROAD) FROM MALMESBURY ALONG NATIONAL ROAD AND KOEBERG ROAD, THROUGH MILNERTON INTO MAITLAND THEN VIA VOORTREKKER ROAD, ALBERT ROAD, RUSSEL STREET, SIR LOWRY ROAD, PIROW STREET TO TERMINAL POINT ON THE CAPE TOWN STATION DECK. RETURN VIA THE SAME ROUTE.

MAMRE - CAPE TOWN (VIA PELLA) -FROM MAMRE VIA MAMRE LOCAL ROAD, DARLING ROAD AND MISSION ROAD TO PELLA, BACK ONTO AND ALONG THE DARLING ROAD AND CAPE TOWN/MALMESBURY NATIONAL ROAD, ALONG NATIONAL ROAD AND KOEBERG ROAD THROUGH POTSDAM, KILLARNEY, MILNERTON AND BROOKLYN ONTO VOORTREKKER ROAD, NEWMARKET STREET, RUSSEL STREET, SIR LOWRY ROAD, PIROW STREET, OVER PIROW BRIDGE TO TERMINAL POINT ON CAPE TOWN STATION DECK. RETURN VIA THE SAME ROUTE. MAMRE - CAPE TOWN VIA PELLA, PAARL/CAPE TOWN AND MALMESBURY/CAPE TOWN NATIONAL ROAD: ** FROM MAMRE VIA LOCAL ROAD, DARLING ROAD AND MISSION ROAD INTO PELLA, THEN VIA DARLING ROAD, MALMESBURY/CAPE TOWN NATIONAL ROAD, PAARL/CAPE TOWN NATIONAL ROAD, KOEBERG ROAD, VOORTREKKER ROAD, ALBERT ROAD, NEWMARKET STREET, RUSSEL STREET, SIR LOWRY ROAD, PIROW STREET OVER PIROW BRIDGE TO CAPE TOWN STATION DECK. RETURN VIA THE SAME ROUTE. MAMRE - CAPE TOWN (VIA MELKBOSSTRAND) FROM MAMRE VIA MAMRE LOCAL ROAD AND DARLING ROAD TO ITS INTERSECTION WITH CAPE TOWN/DARLING ROAD, ALONG MELKBOSSTRAND/DARLING ROAD TO MELKBOSSTRAND, THEN ALONG THE COAST ROAD TO BLOUBERGSTRAND, THEN VIA KILLARNEY, MILNERTON AND BROOKLYN ONTO VOORTREKKER ROAD AT MAITLAND, CONTINUING ALONG VOORTREKKER ROAD, ALBERT ROAD, NEWMARKET STREET, RUSSEL STREET, SIR LOWRY ROAD, PIROW STREET OVER PIROW BRIDGE TO TERMINAL POINT ON THE CAPE TOWN STATION DECK. RETURN VIA THE SAME ROUTE. MAMRE - CAPE TOWN (VIA DASSENBERG, CHATSWORTH AND ADDERLEY ROAD) FROM MAMRE VIA SAXONWORLD, CHATSWORTH AND DASSENBERG ONTO NATIONAL ROAD, THEN VIA PHILADELPHIA, ADDERLEY ROAD, DURBANVILLE, BELLVILLE, VOORTREKKER ROAD, ALBERT ROAD, NEWMARKET STREET, RUSSEL STREET, SIR LOWRY ROAD, PIROW STREET OVER PIROW BRIDGE TO TERMINAL POINT ON THE CAPE TOWN STATION DECK. RETURN VIA THE SAME ROUTE. DARLING - MAMRE - CAPE TOWN (VIA PAARDEN EILAND) FROM TERMINAL POINT AT THE ENTRANCE TO THE TOWNSHIP AT DARLING, THROUGH MAMRE ALONG DARLING ROAD TO ITS JUNCTION WITH THE MALMESBURY/CAPE TOWN NATIONAL ROAD, THEN VIA POTSDAM, KILLARNEY, MILNERTON, KOEBERG ROAD, WYATT STREET (PAARDEN EILAND) SECTION STREET, MARINE DRIVE, TABLE BAY BOULEVARD (WOODSTOCK), LOWER CHURCH STREET, NEW MARKET STREET, RUSSEL STREET, SIR LOWRY ROAD, PIROW STREET, PIROW BRIDGE TO TERMINAL POINT ON CAPE TOWN STATION DECK. RETURN VIA THE SAME ROUTE. NYANGA/GUGULETU TO CALTEX REFINERY/POTSDAM FROM NYANGA TERMINUS VIA GUGULETU AND ROADS NY6 AND NY1 TO KLIPFONTEIN ROAD THEN VIA: (A) VANGUARD DRIVE (AND LANGA) AND GUNNERS CIRCLE; AND/OR (B) NYANGA WEST ROAD, BOUNDARY ROAD, VANGUARD DRIVE, MALMESBURY NATIONAL ROAD TO CALTEX (AFRICA) LIMITED REFINERY AND POTSDAM AND RETURN VIA THE SAME ROUTE. MFULENI TO KUILS RIVER STATION VIA BLACKHEATH STATION: ROUTE A:- FROM MFULENI TOWNSHIP VIA UNNAMED ACCESS ROAD. FROM TOWNSHIP, UNNAMED ROAD, UNNAMED ROAD, UNNAMED ROAD, UNNAMED ROAD, UNNAMED ROAD, UNNAMED ROAD, MAIN ROAD, CAMPAGNE STREET, FABRIEK STREET, UNNAMED ROAD,

SAMMY ROAD, STATION ROAD. RETURN VIA THE SAME ROUTE. ROUTE B - MFULENI TO KUILS RIVER STATION VIA NOOIENSFONTEIN ROAD - FROM MFULENI TOWNSHIPS VIA UNNAMED ROAD. FROM TOWNSHIPS, UNNAMED ROAD, NOOIENSFONTEIN ROAD, RAILWAY BRIDGE, DE KUILERN STREET, MURRAY STREET, UNNAMED ROAD, SAMMY ROAD, STATION ROAD. RETURN VIA THE SAME ROUTE. ROUTE C: - MFULENI - NYANGA AND GUGULETU - FROM MFULENI VIA UNNAMED ROAD, THEN ALONG OLD STRAND - CAPE TOWN ROAD TO ITS JUNCTION WITH NATIONAL ROAD N2 AT SWARTKLIP JUNCTION. THEN VIA NATIONAL ROAD N2 AS FAR AS BORCHARDS QUARRY ROAD. THEN ALONG BORCHARDS QUARRY ROAD, NY108, OWEN DRIVE, MILLERS STREET, ZWELITSHA DRIVE, SITHANDATU AVENUE, TERMINUS STREET, NY78, NY1, NY109 TO TERMINUS AT HEIDEVELD STATION. RETURN JOURNEY VIA THE SAME ROUTE. ROUTE D - MFULENI - FAURE - FROM MFULENI VIA UNNAMED ROAD THEN ALONG OLD CAPE TOWN - STRAND ROAD AS FAR AS FAURE. RETURN VIA THE SAME ROUTE. KHAYELITSHA - SOMERSET WEST ***** FROM KHAYELITSHA BUS TERMINUS VIA KHAYELITSHA, LINK ROAD TO SITE C (SITE SERVICE CAMP), THROUGH SITE C TO SWARTKLIP ROAD, RIGHT ONTO KUILS RIVER FREEWAY, ONTO N2 TOWARDS SOMERSET WEST, LEFT R44, RIGHT MAIN ROAD, RIGHT CHURCH STREET TO SOMERSET WEST BUS TERMINUS. RETURN OVER THE REVERSE OF THE ABOUT ROUTE. ATLANTIS ****** A) ATLANTIS - SAXONSEA (INTERNAL) FROM C/O STARKE AND C. UYS VIA C UYS, KERRIA STREET, GARDENIA STREET, OVER CHAREL UYS STREET INTO GARDENIA STREET, GROSVENORE, PALMER, MEERMIN, REYGERSDAL, CHAREL UYS, SAMPSON RIGHT AROUND WESFLEUR, ANNA LANE VIA GROSVENOR TO SAXONSEA TERMINUS AND RETURN. B) ATLANTIS - CNR HEIN AND KLIPFONTEIN ROAD, CAPE TOWN METROPOLITAN AREA ** DEPART SAXONSEA TERMINUS, GROSVENOR, ANNA LANE, BRUTUS, CHAREL UYS, REYGERSDAL, MEERMIN, PALMER AVENUE, GROSVENOR INTO GARDENIA, KERRIA, CHAREL UYS, DASSENBERG DRIVE, WESTCOAST ROAD, BLAAUWBERG (VIA TABLE VIEW SHOPPING CENTRE), KOEBERG ROAD, (VIA KILLARNEY TERMINUS), MONTAGUE DRIVE, BOSMANDAM ROAD, N7, VANGUARD DRIVE, KLIPFONTEIN ROAD, HEINS ROAD, LANSDOWNE ROAD, OTTERY ROAD, LONEDOWN ROAD, STONELANDS ROADS, SURREN ROAD, HANOVER PARK TERMINUS AND RETURN. C) ATLANTIS (WESFLEUR) - MAMRE AND RETURN FROM A.D.E. VIA WILLIAM GOURLAY, CHARLES PIERS, NIEL HARE ROAD, JOHN VAN NIEKERK STREET, CHAREL UYS DRIVE, CHRISTOPHER STARKE, CHAREL UYS DRIVE, OLD MAMRE/DARLING ROAD, MAMRE MAIN ROAD, AROUND TRAFFIC CIRCLE, ENON ROAD, PARADISE ROAD, SILVERSTREAM ROAD, TO CNR. OLD MAMRE/DARLING ROAD AND RETURN. D) ATLANTIS (WESFLEUR) - MALMESBURY AND RETURN FROM A.D.E. VIA WILLIAM GOURLAY, CHARLES PIERS, NIEL HARE ROAD, JOHN VAN NIEKERK STREET, CHAREL UYS, JOHAN VAN NIEKERK STREET, CHRISTOPHER STARKE,

CHAREL UYS, MELKBOS STREET (ATLANTIS INDUSTRIA), KLEIN DASSENBERG DRIVE, Ν7 TOWARDS KALBASKRAAL ROAD, ONTO KALBASKRAAL ROAD, N7, ABBOTSDALE ROAD, DISIA STREET, ACACIA STREET, JAKARANDA STREET, ACRELAAN, FRAISIA STREET, GARDENIA STREET, HIVICUS STREET, LEEUBEKKIE STREET, HANEKOM STREET, GARDENIA STREET. IRIS STREET, JAKARANDA STREET, ZAMIA STRAAT, MALMESBURY TERMINUS AND RETURN. TO AND FROM MITCHELLS PLAIN *********************** A) MITCHELLS PLAIN - NYANGA STATION FROM THE TERMINUS IN MITCHELLS PLAIN (TOWN CENTRE), EISLEBEN ROAD OR WELTEVREDEN ROAD, LANSDOWNE ROAD, DUINEFONTEIN ROAD, NYANGA STATION AND RETURN. B) MITCHELLS PLAIN - MANNENBERG TERMINUS ************************************* MITCHELLS PLAIN TERMINUS (TOWN CENTRE), EISLEBEN ROAD OR WELTEVREDEN ROAD. LANSDOWNE ROAD, VYGEKRAAL STREET, MANENBERG TERMINUS AND RETURN. C) MITCHELLS PLAIN - BLUE WATERS HOLIDAY RESORT FROM TERMINUS IN MITCHELLS PLAIN (TOWN CENTRE), VIA SWARTKLIP ROAD TO THE MUNICIPAL OFFICE IN BLUE WATERS HOLIDAY RESORT AND RETURN. D) MITCHELLS PLAIN - SWARTKLIP INDUSTRIA ***** FROM TERMINUS IN MITCHELLS PLAIN (TOWN CENTRE) VIA MORGENSTER TO THE TERMINUS AT SWARTKLIP INDUSTRIA AREA AND RETURN. E) MITCHELLS PLAIN - CROSSROADS ***** FROM TERMINUS IN MITCHELLS PLAIN (TOWN CENTRE) VIA EISLEBEN ROAD TO TERMINUS IN CROSSROADS AND RETURN. F) MITCHELLS PLAIN TERMINUS - MITCHELLS PLAIN RAILWAY STATION BETWEEN TERMINUS IN MITCHELLS PLAIN (TOWN CENTRE) AND THE RAILWAY STATION IN MITCHELLS PLAIN AND RETURN. G) MITCHELLS PLAIN INTERNAL ROUTE ************ LENTEGEUR STATION BUS TERMINUS, LAVENDER ROAD, MERRYDALE ROAD, SNAPDRAGON ROAD, EISLEBEN ROAD, EROS WAY, MITCHELL AVENUE, MORGENSTER ROAD, WESTGATE MALL, MORGENSTER ROAD, DAGBREEK STREET, PARK ROAD, THE CEDARS, WELTEVREDEN, SPINE ROAD, CARAVELLE ROAD, MERRYDALE ROAD, SPINE ROAD, KATDORING STREET 6TH AVENUE 7TH AVENUE, TOWN CENTRE TERMINUS AND RETURN. H) STRANDFONTEIN - BUCK ROAD TERMINUS FROM STRANDFONTEIN (SUBURB OF MITCHELLS PLAIN) VIA STRANDFONTEIN ROAD, FIFTH AVENUE TO BUCK ROAD TERMINUS AND RETURN. I) STRANDFONTEIN - HANOVER PARK TERMINUS FROM STRANDFONTEIN (SUBURB OF MITCHELLS PLAIN) VIA STRANDFONTEIN ROAD, WETTON CIRCLE, LANSDOWNE ROAD TO HANOVER PARK TERMINUS AND RETURN TO STRANDFONTEIN. J) STRANDFONTEIN - MUIZENBERG ***** FROM STRANDFONTEIN (SUBURB OF MITCHELLS PLAIN) VIA BADEN POWELL DRIVE,

ROYAL ROAD, BEACH ROAD TO ATLANTIC ROAD TERMINUS, MUIZENBERG AND RETURN VIA THE SAME ROUTE. K) MITCHELLS PLAIN - ATHLONE INDUSTRIA FROM MITCHELLS PLAIN (TOWN CENTRE) VIA WELTEVREDEN ROAD, LANSDOWNE ROAD, VANGUARD DRIVE, NEW TURFHALL ROAD, DAVID STREET, NOLL STREET, ANGELA STREET AND CLAUDE STREET TO ATHLONE INDUSTRIA AND RETURN VIA THE SAME ROUTE. THE FOLLOWING CONDITIONS ARE IMPOSED ON THIS OPERATING LICENCE IN RESPECT OF SCHEDULED BUS SERVICES. THE OPERATING LICENCE IS ISSUED FOR A PERIOD OF FIVE YEARS OR UNTIL THE CURRENT INTERIM CONTRACT IS REPLACED BY A NEGOTIATED CONTRACT (ENTERED INTO BETWEEN THE CITY OF CAPE TOWN AND THE GOLDEN ARROW BUS SERVICES) AS CONTEMPLATED IN SECTION 41 OF THE NATIONAL LAND TRANSPORT ACT (ACT 5 OF 2009), WHICHEVER OCCURS FIRST. WHERE THE INTERIM CONTRACT BETWEEN THE PROVINCIAL GOVERNMENT AND THE OPERATING LICENCE HOLDER (INCLUDING ALL ADDENDUMS TO THIS CONTRACT) IS TERMINATED, THE OPERATING LICENCE WILL BE CANCELLED SUMMARILY. WHERE THE INTERIM CONTRACT IS AMENDED SO AS TO CHANGE THE AUTHORITY CONVEYED BY THE OPERATING LICENCE, OR TO EXTEND THE DURATION OF THE CONTRACT, THE PROVINCIAL REGULATORY ENTITY MUST AMEND THE OPERATING LICENCE ACCORDINGLY. THE SERVICE TO WHICH THE OPERATING LICENCE RELATES MUST BE PROVIDED IN ACCORDANCE WITH THE VEHICLE OPERATOR AGREEMENT ENTERED INTO BETWEEN THE PROVINCIAL GOVERNMENT AND THE OPERATING LICENCE HOLDER. CHARTER SERVICE * * * * * * * * * * * * * 1.FROM POINTS WITHIN A RADIUS OF 20 KM FROM THE OPERATOR'S PLACE OF BUSINESS AT CHRISTOPHER STARK ROAD, ATLANTIS TO PLACES SITUATED WITHIN AN AREA WITH A RADIUS OF 240 KILOMETRES AND RETURN. 2.FROM POINTS WITHIN A RADIUS OF 67 KM FROM THE OPERATOR'S PLACE OF BUSINESS AT 103 BOFORS CIRCLE, EPPING INDUSTRIA TO PLACES SITUATED WITHIN AN AREA WITH A RADIUS OF 240 KILOMETRES AND RETURN. 3.FROM POINTS WITHIN THE MAGISTERIAL DISTRICTS OF BELLVILLE, CAPE TOWN, SIMONSTOWN, WYNBERG, GOODWOOD, KUILS RIVER AND BRACKENFELL TO PLACES SITUATED WITHIN AN AREA WITH A RADIUS OF 240 KILOMETRES AND RETURN 4. FROM POINTS WITHIN A RADIUS OF 20KM FROM MAMRE TO PLACES SITUATED WITHIN AN AREA WITH A RADIUS OF 240 KILOMETRES AND RETURN. CONVEYANCE BY TENDER OR CONTRACT: CONVEYANCE UNDERTAKEN AS AND WHEN REQUIRED - THE CONVEYANCE BY CONTRACT OR AGREEMENT WITH ANY INDUSTRIAL OR COMMERCIAL CONCERN ON THE FOLLOWING ROUTES: WITHIN THE MAGISTERIAL DISTRICT OF THE CAPE, BELLVILLE, WYNBERG, (A) GOODWOOD, KUILS RIVER AND SIMONSTOWN OF THE EMPLOYEES IN THE EMPLOY OF SUCH CONCERN BETWEEN RESIDENTIAL AREA AND PLACE OF EMPLOYMENT WITHIN THE MAGISTERIAL DISTRICTS OF THE CAPE, BELLVILLE, WYNBERG, GOODWOOD, KUILS RIVER AND SIMONSTOWN ALONG ANY EXISTING BUS ROUTE OPERATED BY THE HOLDER OR ALONG ANY COMBINATION OF SUCH ROUTES WITH A DEVIATION FROM OR TO POINTS SITUATED ON EXISTING BUS ROUTES TO OR FROM POINTS SITUATED WITHIN A RADIUS

OF 3 KM FROM SUCH ROUTES AND RETURN. TIMETABLE: AS AND WHEN REQUIRED. SCALE OF CHARGES: AS CONTRACTED (B) PERSONS ATTENDING SOCIAL FUNCTIONS OR OTHER PLACES OF AMUSEMENT OR SIGHTSEEING TOURS TO PLACES OF INTEREST OR ATTENDING PICNICS AND SPORTS. FROM ANY PLACE SITUATED NOT MORE THAN 2KM FROM ANY OTHER PLACE SITUATED NOT MORE THAN 2 KM FROM AN EXISTING AUTHORISED ROUTE OF THE HOLDER. (C) PERSONS ATTENDING HOSPITALS OR CLINICS FOR THE PURPOSE OF RECEIVING MEDICAL TREATMENT OR UNDERGOING MEDICAL EXAMINATIONS FROM ANY PLACE SITUATED NOT MORE THAN 2 KM FROM ANY EXISTING AUTHORISED ROUTE OR THE HOLDER TO HOSPITALS OR CLINICS SITUATED NOT MORE THAN 2KM FROM AN EXISTING AUTHORISED ROUTE OF THE HOLDER AND RETURN. GENERIC CONDITIONS IMPOSED ON THIS OPERATING LICENCE IN TERMS OF SECTION 57(5) OF THE NLTA 5/2009: A).THAT THE SERVICE AUTHORIZED BY THE OPERATING LICENCE IS PROVIDED WITH А VEHICLE THAT IS AT ALL TIMES COMPLIANT WITH THE CONDITIONS OF THE NATIONAL. ROAD TRAFFIC ACT (93 OF 1996) AND THE NATIONAL LAND TRANSPORT ACT (ACT 5 OF 2009). B).THAT THE SERVICE AUTHORIZED BY THE OPERATING LICENCES IS AT ALL TIMES PROVIDED IN A MANNER THAT IS SAFE FOR PASSENGERS AND THAT PASSENGERS ARE AT ALL TIMES TREATED WITH RESPECT AND DIGNITY. C). THAT THE OPERATING LICENCE ONLY BE USED IN RESPECT OF THE VEHICLE SPECIFIED THEREIN. D).THE OPERATOR MUST ENSURE THAT THE DRIVER OF THE VEHICLE SPECIFIED IN THE OPERATING LICENCE IS PROPERLY LICENCED AND HOLD THE REQUIRED PROFESSIONAL DRIVING PERMIT (PRDP). E).THAT THE OPERATOR AND HIS OR HER AUTHORISED EMPLOYEES ALWAYS MAINTAIN GOOD RELATIONS WITH THE GOVERNMENT DEPARTMENTS. F). THE OPERATOR OR HIS OR HER AUTHORISED EMPLOYEES MAY NOT THREATEN OR INTIMIDATE ANY PERSON OR FELLOW OPERATORS. G).WHERE THE OPERATOR OR HIS OR HER AUTHORISED EMPLOYEES IS INVOLVED IN VIOLENT CONFRONTATIONS, THE OPERATING LICENCE WILL BE SUMMARILY CANCELLED USING THE PROVISIONS OF SECTION 79 OF THE NLTA. H).THE OPERATOR AND HIS OR HER AUTHORISED EMPLOYEES MAY NOT DISRUPT ANY GOVERNMENT MEETINGS. I).THE VEHICLE SPECIFIED IN THIS OPERATING LICENCE IS REGISTERED IN THE NAME OF THE OPERATING LICENCE HOLDER J).A DUPLICATE ORIGINAL OPERATING LICENCE MARKED "FOR THE FILE" HAS BEEN ISSUED FOR THE SAME VEHICLE. THE SERIAL NUMBER OF THIS FACE VALUE DOCUMENT IS 3440602. THIS DUPLICATE DOCUMENT MUST BE KEPT IN A SAFE PLACE BY THE OPERATOR (NOT IN THE VEHICLE) AND CANNOT BE USED TO PROVIDE ANY FORM OF PUBLIC TRANSPORT SERVICE. K.WHERE THE ORIGINAL OPERATING LICENCE "MARKED FOR THE VEHICLE" IS LOST OR DAMAGED, THE HOLDER MUST IMMEDIATELY APPLY FOR A DUPLICATE OPERATING LICENCE. THE DUPLICATE ORIGINAL OPERATING LICENCE MARKED "FOR THE FILE" MAY HOWEVER BE USED BY THE OPERATOR DURING COURT CASES TO SHOW THAT THE VEHICLE IS LINKED TO A VALID OPERATING LICENCE.

L).WHERE THE DUPLICATE ORIGINAL OPERATING LICENCE MARKED "FOR THE FILE" TS USED TO PROVIDE A PUBLIC TRANSPORT SERVICE WITH A VEHICLE NOT SPECIFIED THEREIN (DIFFERENT REGISTRATION, CHASSIS OR ENGINE NUMBER), THE OPERATING LICENCE WILL BE SUMMARILY WITHDRAWN USING THE PROVISIONS OF SECTION 79 OF THE NATIONAL LAND TRANSPORT ACT (ACT NO.5 OF 2009). IN SUCH CASES, THE OPERATOR WILL HAVE TO SURRENDER BOTH ORIGINAL OPERATING LICENCES AS WELL AS DISTINGUISHING MARKS RELATING TO THE SERVICE. OP.8246979. (2) G.A.B.S. (PTY) LTD ID NO 920123407. (3) DISTRICT: GANYESA. POSTAL ADDRESS: P.O. BOX 1795, CAPE TOWN, 8000. (4) NEW APPLICATION. (5) 1 X 91 PASSENGERS. (6) THE CONVEYANCE OF PERSONS ON A PARTICULAR BUS ROUTE. (7) AUTHORITY: BUS ROUTES: ******* PASSENGERS AND THEIR PERSONAL EFFECTS, LUGGAGE AND PARCELS WITHIN THE MAGISTERIAL DISTRICTS OF THE CAPE, WYNBERG, BELLVILLE, SIMONSTOWN, GOODWOOD AND KUILSRIVER AND PASSENGERS AND THEIR PERSONAL EFFECTS, LUGGAGE AND PARCELS OVER THE FOLLOWING ROUTES CITY - BLOUBERG - MELKBOSSTRAND - FROM RIEBEECK STREET, ADDERLEY STREET, HEERENGRACHT, HERTZOG BOULEVARD, PIROW STREET, NATIONAL ROAD, MARINE DRIVE, PAARDEN ISLAND ROAD, CARLISLE STREET, NEPTUNE STREET, SERVICE ROAD, SECTION STREET, KOEBERG ROAD TO KILLARNEY, THEN BLOUBERG MAIN ROAD, OTTO DU PLESSIS DRIVE, SIR DAVID BAIRD DRIVE, BLOUBERG, THEN ALONG SIR BAIRD DRIVE, OTTO DU PLESSIS DRIVE, 11TH AVENUE (MELKBOSSTRAND), MOSTERT STREET, TO TERMINUS ΙN 6TH AVENUE: RETURNING VIA 6TH AVENUE, OTTO DU PLESSIS DRIVE, THEN SAME ROUTE AS FAR AS HEERENGRACHT, HANS STRIJDOM AVENUE, LONG STREET TO RIEBEECK STREET. SCOTTSDENE (KRAAIFONTEIN) - HOCROFT FARM - DURBANVILLE FROM SCOTTSDENE (KRAAIFONTEIN) ALONG THE OLD PAARL ROAD LEFT INTO AND ALONG THE FISANTEKRAAL - AGTER PAARL ROAD THEN LEFT INTO AND ALONG THE MALMESBURY - DURBANVILLE ROAD TO A TERMINAL POINT IN DURBANVILLE. RETURN VIA THE SAME ROUTE . BELLVILLE STATION - KRAAIFONTEIN - SCOTTSDENE AND DE NOVO FROM BLANCKENBERG STREET AND/OR CHARL MALAN STREET ALONG RAILWAY STREET, WILSHAMER STREET, CHARL MALAN STREET, DURBAN STREET, VOORTREKKER ROAD, OT.D PAARL ROAD, AS FAR AS DE NOVO - RETURNING VIA OLD PAARL ROAD, VOORTREKKER ROAD, DURBAN STREET, RAILWAY STREET, BLANCKENBERG STREET AND WILSHAMMER STREET TO CHARL MALAN STREET. BELLVILLE STATION - BLACKHEATH - LAYMORE FARM FROM BELLVILLE STATION, VIA SOUTH STREET, BLANCKENBERG STREET, WILSHAMMER

STREET, CHARL MALAN STREET, VOORTREKKER ROAD, STRAND ROAD, STATION ROAD ΤO KUILS RIVER STATION, RETURNING TO STRAND ROAD AND CONTINUING AS FAR AS: A. JUNCTION OF WIMBLEDON ROAD, THEN ALONG WIMBLEDON ROAD TO B.M.C. MOTOR COMPANY WORKS, RETURNING VIA SAME ROUTE TO BELLVILLE STATION. B. LAYMORE FARM, RETURNING VIA SAME ROUTE TO BELLVILLE STATION. EERSTE RIVER - KLEINVLEI ******* FROM EERSTE RIVER STATION VIA THE STRAND ROAD THEN ALONG KLEINVLEI STREET AND KEEROM STREET TO A POINT AT THE END OF THE EXISTING KEEROM STREET NEAR ITS INTERSECTION WITH PROTEA AVENUE. RETURN VIA THE SAME ROUTE TO EERSTE RIVER STATION. MOWBRAY - CALTEX REFINERY - POTSDAM ***** FROM MOWBRAY VIA DURBAN ROAD, KLIPFONTEIN ROAD, ATHLONE, KLIPFONTEIN ROAD. VANGUARD DRIVE, GUNNERS CIRCLE, VANGUARD DRIVE AND BOUNDARY ROAD AND MALMESBURY NATIONAL ROAD (N7), TO CALTEX (AFRICA) LIMITED REFINERY AND POTSDAM. KILLARNEY - NUCLEAR POWER STATION AT DUINEFONTEIN FROM THE CAMBRIDGE HOTEL, MILNERTON VIA KOEBERG ROAD TO KILLARNEY THEN VTA BLOUBERG MAIN ROAD, OTTO DU PLESSIS DRIVE, SIR DAVID BAIRD DRIVE, BLOUBERG THEN ALONG SIR DAVID BAIRD DRIVE, OTTO DU PLESSIS DRIVE, 11TH AVENUE (MELKBOSSTRAND) MOSTERT STREET AS FAR AS MELKBOSSTRAND TERMINUS IN 6TH AVENUE THEN ALONG THE DUINEFONTEIN ROAD AS FAR AS THE NUCLEAR POWER STATION AT DUINEFONTEIN. RETURN VIA THE SAME ROUTE. HANOVER PARK - FIRGROVE (DIRECT) FROM FIRGROVE STATION ROAD, INTO VOORTREKKER ROAD PASS FAURE STATION, LEFT INTO THE STELLENBOSCH NATIONAL ROAD, RIGHT INTO OLD STRAND ROAD, LEFT INTO THE KUILS RIVER NATIONAL ROAD, RIGHT INTO THE SWARTKLIP ROAD, OVER THE RAILWAY CROSSING TO CROSSROADS AT PHILIPPI. ALONG LANSDOWNE ROAD INTO HANOVER PARK AVENUE, SURRAN ROAD, STONELANDS ROAD, LONSTON ROAD, TO A TERMINAL POINT IN LANSPORT ROAD, HANOVER PARK TERMINUS. RETURN VIA THE SAME ROUTE. FIRGROVE - HANOVER PARK (VIA COAST ROAD) FROM FIRGROVE STATION VIA OLD STRAND ROAD LEFT INTO AND ALONG STELLENBOSCH ROAD OVER NATIONAL ROAD (N2) BRIDGE INTO THE COASTAL ROAD (BADEN POWELL DRIVE) RIGHT INTO AND ALONG SWARTKLIP ROAD LEFT INTO LANSDOWNE ROAD RIGHT INTO HEIN ROAD LEFT INTO LANSDOWNE ROAD AS FAR AS HANOVER PARK TERMINUS. RETURN VIA THE SAME ROUTE. DASSENBERG - KILLARNEY ***** FROM DASSENBERG - SIDING AND CHATSWORTH ALONG THE LOCAL ROAD TO ITS INTERSECTION WITH CAPE TOWN/MALMESBURY NATIONAL ROAD (N7) ALONG THE NATIONAL ROAD TO ITS INTERSECTION WITHIN THE ROAD LEADING TO POTSDAM. THROUGH POTSDAM TO AN INTERCHANGE POINT AT KILLARNEY. RETURN VIA SAME ROUTE. KILLARNEY - HANOVER PARK

***** FROM KILLARNEY VIA KOEBERG ROAD, PLATTERKLOOF ROAD, MALMESBURY NATIONAL ROAD (N7), VANGUARD DRIVE, HEIN ROAD AND LANSDOWNE ROAD TO HANOVER PARK TERMINUS. RETURN VIA SAME ROUTE. DASSENBERG SIDING - CAPE TOWN VIA NATIONAL ROAD ***** FROM DASSENBERG SIDING VIA CHATSWORTH AND GROENRIVIER ONTO AND ALONG THE NATIONAL ROAD (N7), KOEBERG ROAD, VOORTREKKER ROAD, ALBERT ROAD, RUSSEL STREET, SIR LOWRY ROAD, PIROW STREET OVER PIROW BRIDGE TO TERMINAL POINT ON THE CAPE TOWN GOLDEN ACRE. RETURN VIA THE SAME ROUTE, SUBJECT TO THE CONDITION THAT ON THE FORWARD JOURNEY TO CAPE TOWN NO PASSENGERS BE PICKED UP ALONG THE NATIONAL ROAD (N7) AND ON THE RETURN JOURNEY FROM CAPE TOWN NO PASSENGERS BE SET DOWN ALONG THE NATIONAL ROAD (N7). MALMESBURY ROUTE DESCRIPTION: ***** A) MALMESBURY VIA ABBOTSDALE/KILLARNEY - CAPE TOWN DEPART MALMESBURY TERMINUS IN ZAMIA STREET, LEFT JAKARANDA, LEFT UNKNOWN STREET, LEFT IRIS, RIGHT GARDENIA, RIGHT HANEKOM, LEFT LEEUBEKKIE, LEFT HIVICUS, RIGHT GARDENIA, LEFT FRAISIA, LEFT ACRELAAN, RIGHT JAKARANDA, RIGHT ACACIA, LEFT DISIA, RIGHT ABBOTSDALE ROAD, LEFT N7, RIGHT POTSDAM, KOEBERG ROAD, (VIA KILLARNEY) KOEBERG ROAD, RIGHT VOORTREKKER ROAD, RIGHT AROUND SALT RIVER TRAFFIC CIRCLE INTO ALBERT ROAD, NEWMARKET ROAD, STRAND STREET EXT., LEFT BUITEKANT STREET TO CAPE TOWN, GOLDEN ACRE. B) CAPE TOWN - MALOMESBURY VIA KILLARNEY/ABBOTSDALE DEPART FROM CAPE GOLDEN ACRE, TO BUITEKANT STREET RIGHT STRAND STREET EXT. NEWMARKET ROAD, ALBERT ROAD, INTO SALT RIVER TRAFFIC CIRCLE ARUND LEFT VOORTREKKER ROAD, LEFT KOEBERG ROAD (VIA KILLARNEY) KOEBERG ROAD, POTSDAM, LEFT N7 RIGHT ABBOTDALE ROAD, LEFT DISIA, RIGHT ACACIA, LEFT JAKARANDA, LEFT ACRELAAN RIGHT FRAISIA RIGHT GARDENIA LEFT HIVICUS, RIGHT LEEUBEKKIE RIGHT HANEKOM LEFT GARDENIA, LEFT IRIS, RIGHT UNKNOWN STREET, RIGHT JAKARANDA, RIGHT ZAMIA STREET, TO MALMESBURY TERM. C) CAPE TOWN - WESBANK (MALMESBURY) VIA KILLARNEY/ABBOTSDALE DEPART FROM CAPE TOWN TO BUITEKANT STREET RIGHT, RIGHT STRAND STREET EXT., NEWMARKET ROAD, ALBERT ROAD, INTO SALT RIVER TRAFFIC CIRCLE AROUND LEFT VOORTREKKER ROAD, LEFT KOEBERG (VIA KILLARNEY) KOEBERG ROAD, POTSDAM, LEFT N7 RIGHT ABBOTSDALE ROAD, LEFT DISIA, RIGHT ACACIA, LEFT JAKARANDA, LEFT ACRELAAN, RIGHT FRAISIA, RIGHT GARDENIA, LEFT HIVICUS, RIGHT LEEUBEKKIE, RIGHT HANEKOM, LEFT GARDENIA, LEFT IRIS, RIGHT UNKNOWN STREET, RIGHT JAKARANDA, RIGHT ZAMIA STREET, IN VIA MALMESBURY TERM VIA IRIS ROAD, ALPHA, RIGHT MYRTLE ROAD, RIGHT THEN WESTBANK PARKING AREA. D) WESBANK (MALMESBURY) - CAPE TOWN VIA ABBOTSDALE/KILLARNEY DEPART FROM WESBANK PARKING AREA, THEN LEFT MYRTLE ROAD, RIGHT ALPHA, IRIS ROAD VIA MALMESBURY TERMINUS IN ZAMIA STREET, LEFT JAKARANDA, LEFT UNKNOWN STREET, LEFT IRIS, RIGHT GARDENIA, RIGHT HANEKOM, LEFT LEEUBEKKIE, LEFT

No. 35418 575

HIVICUS, RIGHT GARDENIA, LEFT FRAISIA, LEFT ACRELAAN, RIGHT JAKARANDA, RIGHT ACACIA, LEFT DISIA, RIGHT ABBOTSDALE ROAD, LEFT N7, RIGHT POTSDAM, KOEBERG ROAD, (VIA KILLLARNEY) KOEBERG ROAD, RIGHT VOORTREKKER ROAD, RIGHT AROUND SALT RIVER TRAFFIC CIRCLE INTO ALBERT ROAD, NEWMARKET ROAD, STRAND STREET EXT., LEFT BUITEKANT STREET TO CAPE TOWN GOLDEN ACRE. E) MALMESBURY - A.D.E. VIA ABBOTSDALE/KALBASKRAAL/ATLANTIS IND DEPART MALMESBURY TERMINUS IN ZAMIA STREET, LEFT JAKARANDA, LEFT UNKNOWN STREET, LEFT IRIS, RIGHT GARDENIA, RIGHT HANEKOM, LEFT LEEUBEKKIE, LEFT HIVICUS, RIGHT GARDENIA, LEFT FRAISIA, LEFT ACRELAAN, RIGHT JAKARANDA, RIGHT ACACIA, LEFT DISIA, RIGHT ABBOTSDALE ROAD, LEFT N7, LEFT INTO KALBASKRAAL ROAD, THEN RETURN VIA KALBASKRAAL ROAD TOWARDS N7, THEN TURN LEFT ONTO N7, RIGHT KLEIN DASSENBERG DRIVE, RIGHT MELKBOS (ATLANTIS IND), LEFT CHRISTOPHER STARKE, THEN ACROSS CHAREL UYS INTO CHRISTOPHER STARKE, LEFT JOHN VAN NIEKERK, THEN OVER CHAREL UYS INTO JOHAN VAN NIEKERK, THEN RIGHT NEIL HARE, RIGHT CHARLES PIERS, RIGHT VIA WILLIAM GOURLAY TO A.D.E. F) A.D.E. MALMESBURY VIA ATLANTIS IND/KALBASKRAAL/ABBOTSDALE DEPART FROM A.D.E. TO GOURLAY WILLIAM VIA LEFT CHARLES PIERS, LEFT NEIL HARE, THEN LEFT JOHN VAN NIEKERK, INTO CHAREL UYS, THEN OVER JOHAN VAN NIEKERK, CHRISTOPHER STARKE, INTO CHAREL UYS, THEN CHRISTOPHER STARKE, RIGHT (ATLANTIS IND) MELKBOS LEFT KLEIN DASSENBERG DRIVE, LEFT N7 ONTO TURN RIGHT N7 RIGHT TOWARDS KALBASKRAAL ROAD, VIA THEN RETURN RIGHT ABBOTSDALE ROAD, LEFT DISIA, RIGHT ACACIA, LEFT JAKARANDA, LEFT ACRELAAN, RIGHT FRAISIA, RIGHT GARDENIA, LEFT HIVICUS, RIGHT LEEUBEKKIE RIGHT HANEKOM, LEFT GARDENIA, LEFT IRIS, RIGHT UNKNOWN STREET, JAKARANDA, RIGHT ZAMIA STREET, TO MALMESBURY TERM. G) MALMESBURY VIA ABBOTSDALE/KALBASKRAAL/KILLARNEY - CAPE TOWN DEPART MALMESBURY TERMINUS IN ZAMIA STREET, LEFT JAKARANDA, LEFT UNKNOWN STREET, LEFT IRIS, RIGHT GARDENIA, RIGHT HANEKOM, GARDENIA, RIGHT HANEKOM, LEFT LEEUBEKKIE, LEFT HIVICUS, RIGHT GARDENIA, LEFT FRAISIA, LEFT ACRELAAN, RIGHT JAKARANDA, RIGHT ACACIA, LEFT DISIA, RIGHT ABBOTSDALE ROAD, LEFT Ν7, RIGHT POTSDAM, KOEBERG ROAD, (VIA KILLARNEY) KOEBERG ROAD, RIGHT VOORTREKKER ROAD, RIGHT AROUND SALT RIVER TRAFFIC CIRCLE INTO ALBERT ROAD, NEWMARKET ROAD, STRAND STREET EXT., LEFT BUITEKANT STREET TO CAPE TOWN GOLDEN ACRE. H) CAPE TOWN - MALMESBURY VIA KILLARNEY / KALBASKRAAL / ABBOTSDALE DEPART FROM CAPE TOWN GOLDEN ACRE TO BUITEKANT STREET, RIGHT STRAND STREET, EXT NEWMARKET ROAD, ALBERT ROAD, INTO SALT RIVER TRAFFIC CIRCLE AROUND LEFT VOORTREKKER ROAD, LEFT KOEBERG ROAD, (VIA KILLARNEY) KOEBERG ROAD, POTSDAM LEFT N7 RIGHT ABBOTSDALE ROAD, LEFT DISIA LEFT JARKANDA, RIGHT ACRELAAN, RIGHT FRAISIA, RIGHT GARDENIA LEFT HIVICUS, RIGHT LEEUBEKKIE, RIGHT HANEKOM, LEFT GARDENIA, LEFT IRIS RIGHT UNKNOWN STREET, RIGHT JAKARANDA, RIGHT ZAMIA STREET, TO MALMESBURY TERM. I) MALMESBURY - PHILIDELHIA *****

DEPART MALMESBURY TERMINUS VIA MALMESBURY MAIN ROAD, LEFT OLD MAMRE/DARLING ROAD, LEFT PHILAPDELPHIA ROAD TO PHILADELPHIA TERMINUS. J) PHILADELPHIA - MALMESBURY DEPART FROM RIGHT PHILAPDELPHIA ROAD TO PHILADELPHIA TERMINUS, RIGHT OLD MAMRE/DARLING ROAD, MALMESBURY TERMINUS VIA MALMESBURY MAIN ROAD. K) MALMESBURY - DASSENBERG VIA ABBOTSDALE/KALBASKRAAL DEPART MALMESBURY TERMINUS IN ZAMIA STREET, LEFT JAKARANDA, LEFT UNKNOWN STREET, LEFT IRIS, RIGHT GARDENIA, RIGHT HANEKOM, LEFT LEEUBEKKIE, LEFT HIVICUS, RIGHT GARDENIA, LEFT FRAISIA, LEFT ACRELAAN, RIGHT JAKARANDA, RIGHT ACACIA, LEFT DISIA, RIGHT ABBOTSDALE ROAD, RIGHT N7 LEFT DASSENBERG MAIN ROAD TO DASSENBERG TERMINUS L) DASSENBERG - MALMESBURY ***** DEPART FROM DASSENBERG TERM TO DASSEBERG MAIN ROAD, RIGHT DARLING ROAD/OLD MAMRE INTO MALMESBURY ROAD, VIA MALMESBURY. M) MALMESBURY - DASSENBERG ***** DEPART MALMESBURY TERMINUS VIA MALMESBURY ROAD LEFT INTO OLD MAMRE/DARLING ROAD, LEFT DASSENBERG MAIN ROAD TO DASSENBERG TERMINUS. N) CHATSWORTH VIA DASSENBERG - MALMESBURY DEPART CHATSWORTH TERMINUS IN QUEENS ROAD, LEFT HUDSONSEN ROAD, RIGHT 1ST AVENUE, LEFT MALMESBURY ROAD, RIGHT LINKS, RIGHT MOUNTVIEW ROAD, RIGHT 2ND AVENUE, LEFT ABBOT STREET, RIGHT 5TH AVENUE INTO CHATSWORTH MAIN ROAD, LEFT DASSENBERG MAIN ROAD, LEFT N7, VIA MALMESBURY ROAD TO MALMESBURY TERMINUS. O) MALMESBURY - CHATSWORTH VIA DASSENBERG DEPART FROM MALMESBURY TERMINUS TO MALMESBURY ROAD VIA N7 RIGHT DASSENBERG MAIN ROAD, RIGHT CHARTWORTH MAIN ROAD, INTO 5TH AVENUE, LEFT ABBOT STREET, RIGHT 2ND AVENUE LEFT MOUNTVIEW ROAD LEFT LINKS, LEFT MALMESBURY ROAD, RIGHT 1ST AVENUE, LEFT HUDSONSEN ROAD, RIGHT QUEENS ROAD, IN CHATWORTH TERM. P) DARLING - MALMESBURY DEPART DARLING TERMINUS IN 17TH AVENUE, LEFT DURBAN ROAD, LEFT CALEDON, RIGHT CHURCH STREET, LEFT INTO OLD MAMRE/DARLING STREET, LEFT MALMESBURY ROAD TO TERMINUS. Q) MALMESBURY - DARLING ***** DEPART FROM TERMINUS TO MALMESBURY RIGHT DARLING/OLD MAMRE INTO RIGHT CHURCH STREET LEFT CALEDON, RIGHT DURBAN ROAD, RIGHT 17TH AVENUE DARLING TERMINUS. MALMESBURY - CAPE TOWN ***************** NOT MORE THAN 15 RESIDENTS OF MALMESBURY AND KALBASKRAAL AND RESIDENTS OF MALMESBURY, ABBOTSDALE, KALBASKRAAL AND VAN SCHOORSDRIF - EMPLOYED OR AT SCHOOL IN CAPE TOWN AND VICINITY - BETWEEN WESBANK, MALMESBURY AND THE STATION DECK, CAPE TOWN VIA - THE SAME ROUTE.

ABBOTSDALE - CAPE TOWN ***** FROM MALMESBURY ALONG NATIONAL ROAD, AS FAR AS ROAD LEADING TO ABBOTSDALE. THEN THROUGH ABBOTSDALE AND KALBASKRAAL BACK INTO AND ALONG THE NATIONAL ROAD, TYGERVALLEY ROAD, KOEBERG ROAD, THROUGH MILNERTON AND BROOKLYN INTO MAITLAND THEN VIA VOORTREKKER ROAD, ALBERT ROAD, RUSSEL STREET, SIR LOWRY ROAD AND PIROW STREET, TO TERMINAL POINT ON THE CAPE TOWN STATION DECK. RETURNING VIA THE SAME ROUTE AS FAR AS THE TERMINAL POINT IN ABBOTSDALE, THEN BACK ONTO AND ALONG THE OLD CAPE TOWN/MALMESBURY ROAD INTO MALMESBURY. PHILADELPHIA - CAPE TOWN ***** FROM MALMESBURY ALONG THE OLD MALMESBURY/CAPE TOWN ROAD AS FAR AS THE ROAD LEADING INTO ABBOTSDALE - RETURNING TO MALMESBURY VIA THE SAME ROUTE AND THEN VIA NATIONAL ROAD, THROUGH PHILADELPHIA TO VAN SCHOORSDRIFT, THEN VTA STEELWATER AND KALKFONTEIN, BACK ONTO AND ALONG THE NATIONAL ROAD AND KOEBERG ROAD, THROUGH MILNERTON INTO MAITLAND, THEN VIA VOORTREKKER ROAD, ALBERT ROAD, RUSSEL STREET, SIR LOWRY ROAD AND PIROW STREET TO TERMINAL POINT ON THE CAPE TOWN STATION DECK. RETURNING VIA THE SAME ROUTE AS FAR AS THE TERMINAL POINT IN ABBOTSDALE THEN BACK ONTO AND ALONG THE NATIONAL ROAD INTO MALMESBURY. KALBASKRAAL - CAPE TOWN ***** FROM MALMESBURY ALONG OLD MALMESBURY/CAPE TOWN ROAD INTO ABBOTSDALE THEN RETURNING TO AND ALONG SAME ROAD THROUGH KALBASKRAAL ONTO AND ALONG THE NATIONAL ROAD, TIGERVALLEY ROAD AND KOEBERG ROAD, THROUGH MILNERTON INTO MAITLAND THEN VIA VOORTREKKER ROAD, ALBERT ROAD, RUSSEL STREET, SIR LOWRY ROAD, PIROW STREET TO TERMINAL POINT ON THE CAPE TOWN STATION DECK. RETURNING VIA THE SAME ROUTE. MALMESBURY - CAPE TOWN (NATIONAL ROAD) FROM MALMESBURY ALONG NATIONAL ROAD AND KOEBERG ROAD, THROUGH MILNERTON INTO MAITLAND THEN VIA VOORTREKKER ROAD, ALBERT ROAD, RUSSEL STREET, SIR LOWRY ROAD, PIROW STREET TO TERMINAL POINT ON THE CAPE TOWN STATION DECK. RETURN VIA THE SAME ROUTE. MAMRE - CAPE TOWN (VIA PELLA) -FROM MAMRE VIA MAMRE LOCAL ROAD, DARLING ROAD AND MISSION ROAD TO PELLA, BACK ONTO AND ALONG THE DARLING ROAD AND CAPE TOWN/MALMESBURY NATIONAL ROAD, ALONG NATIONAL ROAD AND KOEBERG ROAD THROUGH POTSDAM, KILLARNEY, MILNERTON AND BROOKLYN ONTO VOORTREKKER ROAD, NEWMARKET STREET, RUSSEL STREET, SIR LOWRY ROAD, PIROW STREET, OVER PIROW BRIDGE TO TERMINAL POINT ON CAPE TOWN STATION DECK. RETURN VIA THE SAME ROUTE. MAMRE - CAPE TOWN VIA PELLA, PAARL/CAPE TOWN AND MALMESBURY/CAPE TOWN NATIONAL ROAD: ** FROM MAMRE VIA LOCAL ROAD, DARLING ROAD AND MISSION ROAD INTO PELLA, THEN VIA DARLING ROAD, MALMESBURY/CAPE TOWN NATIONAL ROAD, PAARL/CAPE TOWN NATIONAL ROAD, KOEBERG ROAD, VOORTREKKER ROAD, ALBERT ROAD, NEWMARKET STREET, RUSSEL STREET, SIR LOWRY ROAD, PIROW STREET OVER PIROW BRIDGE TO

MAMRE - CAPE TOWN (VIA MELKBOSSTRAND)

CAPE TOWN STATION DECK. RETURN VIA THE SAME ROUTE.

FROM MAMRE VIA MAMRE LOCAL ROAD AND DARLING ROAD TO ITS INTERSECTION WITH CAPE TOWN/DARLING ROAD, ALONG MELKBOSSTRAND/DARLING ROAD TO MELKBOSSTRAND, THEN ALONG THE COAST ROAD TO BLOUBERGSTRAND, THEN VIA KILLARNEY, MILNERTON AND BROOKLYN ONTO VOORTREKKER ROAD AT MAITLAND, CONTINUING ALONG VOORTREKKER ROAD, ALBERT ROAD, NEWMARKET STREET, RUSSEL STREET, SIR LOWRY ROAD, PIROW STREET OVER PIROW BRIDGE TO TERMINAL POINT ON THE CAPE TOWN STATION DECK. RETURN VIA THE SAME ROUTE. MAMRE - CAPE TOWN (VIA DASSENBERG, CHATSWORTH AND ADDERLEY ROAD) FROM MAMRE VIA SAXONWORLD, CHATSWORTH AND DASSENBERG ONTO NATIONAL ROAD, THEN VIA PHILADELPHIA, ADDERLEY ROAD, DURBANVILLE, BELLVILLE, VOORTREKKER ROAD, ALBERT ROAD, NEWMARKET STREET, RUSSEL STREET, SIR LOWRY ROAD, PIROW STREET OVER PIROW BRIDGE TO TERMINAL POINT ON THE CAPE TOWN STATION DECK. RETURN VIA THE SAME ROUTE. DARLING - MAMRE - CAPE TOWN (VIA PAARDEN EILAND) FROM TERMINAL POINT AT THE ENTRANCE TO THE TOWNSHIP AT DARLING, THROUGH MAMRE ALONG DARLING ROAD TO ITS JUNCTION WITH THE MALMESBURY/CAPE TOWN NATIONAL ROAD, THEN VIA POTSDAM, KILLARNEY, MILNERTON, KOEBERG ROAD, WYATT STREET (PAARDEN EILAND) SECTION STREET, MARINE DRIVE, TABLE BAY BOULEVARD (WOODSTOCK), LOWER CHURCH STREET, NEW MARKET STREET, RUSSEL STREET, SIR LOWRY ROAD, PIROW STREET, PIROW BRIDGE TO TERMINAL POINT ON CAPE TOWN STATION DECK. RETURN VIA THE SAME ROUTE. NYANGA/GUGULETU TO CALTEX REFINERY/POTSDAM FROM NYANGA TERMINUS VIA GUGULETU AND ROADS NY6 AND NY1 TO KLIPFONTEIN ROAD THEN VIA: (A) VANGUARD DRIVE (AND LANGA) AND GUNNERS CIRCLE; AND/OR (B) NYANGA WEST ROAD, BOUNDARY ROAD, VANGUARD DRIVE, MALMESBURY NATIONAL ROAD TO CALTEX (AFRICA) LIMITED REFINERY AND POTSDAM AND RETURN VIA THE SAME ROUTE. MFULENI TO KUILS RIVER STATION VIA BLACKHEATH STATION: ROUTE A:- FROM MFULENI TOWNSHIP VIA UNNAMED ACCESS ROAD. FROM TOWNSHIP, UNNAMED ROAD, UNNAMED ROAD, UNNAMED ROAD, UNNAMED ROAD, UNNAMED ROAD, UNNAMED ROAD, MAIN ROAD, CAMPAGNE STREET, FABRIEK STREET, UNNAMED ROAD, SAMMY ROAD, STATION ROAD. RETURN VIA THE SAME ROUTE. ROUTE B - MFULENI TO KUILS RIVER STATION VIA NOOIENSFONTEIN ROAD - FROM MFULENI TOWNSHIPS VIA UNNAMED ROAD. FROM TOWNSHIPS, UNNAMED ROAD, NOOIENSFONTEIN ROAD, RAILWAY BRIDGE, DE KUILERN STREET, MURRAY STREET, UNNAMED ROAD, SAMMY ROAD, STATION ROAD. RETURN VIA THE SAME ROUTE. ROUTE C: - MFULENI - NYANGA AND GUGULETU - FROM MFULENI VIA UNNAMED ROAD, THEN ALONG OLD STRAND - CAPE TOWN ROAD TO ITS JUNCTION WITH NATIONAL ROAD N2 AT SWARTKLIP JUNCTION. THEN VIA NATIONAL ROAD N2 AS FAR AS BORCHARDS QUARRY ROAD. THEN ALONG BORCHARDS QUARRY ROAD, NY108, OWEN DRIVE, MILLERS STREET, ZWELITSHA DRIVE, SITHANDATU AVENUE, TERMINUS STREET, NY78, NY1, NY109 TO TERMINUS AT HEIDEVELD STATION. RETURN JOURNEY VIA THE SAME ROUTE. ROUTE D - MFULENI - FAURE - FROM MFULENI VIA UNNAMED ROAD THEN ALONG OLD CAPE TOWN - STRAND ROAD AS FAR AS FAURE. RETURN VIA THE SAME ROUTE. KHAYELITSHA - SOMERSET WEST FROM KHAYELITSHA BUS TERMINUS VIA KHAYELITSHA, LINK ROAD TO SITE C (SITE

SERVICE CAMP), THROUGH SITE C TO SWARTKLIP ROAD, RIGHT ONTO KUILS RIVER FREEWAY, ONTO N2 TOWARDS SOMERSET WEST, LEFT R44, RIGHT MAIN ROAD, RIGHT CHURCH STREET TO SOMERSET WEST BUS TERMINUS. RETURN OVER THE REVERSE OF THE ABOUT ROUTE. ATLANTIS ****** A) ATLANTIS - SAXONSEA (INTERNAL) FROM C/O STARKE AND C. UYS VIA C UYS, KERRIA STREET, GARDENIA STREET, OVER CHAREL UYS STREET INTO GARDENIA STREET, GROSVENORE, PALMER, MEERMIN, REYGERSDAL, CHAREL UYS, SAMPSON RIGHT AROUND WESFLEUR, ANNA LANE VIA GROSVENOR TO SAXONSEA TERMINUS AND RETURN. B) ATLANTIS - CNR HEIN AND KLIPFONTEIN ROAD, CAPE TOWN METROPOLITAN AREA ** DEPART SAXONSEA TERMINUS, GROSVENOR, ANNA LANE, BRUTUS, CHAREL UYS, REYGERSDAL, MEERMIN, PALMER AVENUE, GROSVENOR INTO GARDENIA, KERRIA, CHAREL UYS, DASSENBERG DRIVE, WESTCOAST ROAD, BLAAUWBERG (VIA TABLE VIEW SHOPPING CENTRE), KOEBERG ROAD, (VIA KILLARNEY TERMINUS), MONTAGUE DRIVE, BOSMANDAM ROAD, N7, VANGUARD DRIVE, KLIPFONTEIN ROAD, HEINS ROAD, LANSDOWNE ROAD, OTTERY ROAD, LONEDOWN ROAD, STONELANDS ROADS, SURREN ROAD, HANOVER PARK TERMINUS AND RETURN. C) ATLANTIS (WESFLEUR) - MAMRE AND RETURN ***** FROM A.D.E. VIA WILLIAM GOURLAY, CHARLES PIERS, NIEL HARE ROAD, JOHN VAN NIEKERK STREET, CHAREL UYS DRIVE, CHRISTOPHER STARKE, CHAREL UYS DRIVE, OLD MAMRE/DARLING ROAD, MAMRE MAIN ROAD, AROUND TRAFFIC CIRCLE, ENON ROAD, PARADISE ROAD, SILVERSTREAM ROAD, TO CNR. OLD MAMRE/DARLING ROAD AND RETURN. D) ATLANTIS (WESFLEUR) - MALMESBURY AND RETURN ***** FROM A.D.E. VIA WILLIAM GOURLAY, CHARLES PIERS, NIEL HARE ROAD, JOHN VAN NIEKERK STREET, CHAREL UYS, JOHAN VAN NIEKERK STREET, CHRISTOPHER STARKE, CHAREL UYS, MELKBOS STREET (ATLANTIS INDUSTRIA), KLEIN DASSENBERG DRIVE, Ν7 TOWARDS KALBASKRAAL ROAD, ONTO KALBASKRAAL ROAD, N7, ABBOTSDALE ROAD, DISIA STREET, ACACIA STREET, JAKARANDA STREET, ACRELAAN, FRAISIA STREET, GARDENIA STREET, HIVICUS STREET, LEEUBEKKIE STREET, HANEKOM STREET, GARDENIA STREET, IRIS STREET, JAKARANDA STREET, ZAMIA STRAAT, MALMESBURY TERMINUS AND RETURN. TO AND FROM MITCHELLS PLAIN *********************** A) MITCHELLS PLAIN - NYANGA STATION FROM THE TERMINUS IN MITCHELLS PLAIN (TOWN CENTRE), EISLEBEN ROAD OR WELTEVREDEN ROAD, LANSDOWNE ROAD, DUINEFONTEIN ROAD, NYANGA STATION AND RETURN. B) MITCHELLS PLAIN - MANNENBERG TERMINUS *****

MITCHELLS PLAIN TERMINUS (TOWN CENTRE), EISLEBEN ROAD OR WELTEVREDEN ROAD, LANSDOWNE ROAD, VYGEKRAAL STREET, MANENBERG TERMINUS AND RETURN. C) MITCHELLS PLAIN - BLUE WATERS HOLIDAY RESORT ***** FROM TERMINUS IN MITCHELLS PLAIN (TOWN CENTRE), VIA SWARTKLIP ROAD TO THE MUNICIPAL OFFICE IN BLUE WATERS HOLIDAY RESORT AND RETURN. D) MITCHELLS PLAIN - SWARTKLIP INDUSTRIA FROM TERMINUS IN MITCHELLS PLAIN (TOWN CENTRE) VIA MORGENSTER TO THE TERMINUS AT SWARTKLIP INDUSTRIA AREA AND RETURN. E) MITCHELLS PLAIN - CROSSROADS FROM TERMINUS IN MITCHELLS PLAIN (TOWN CENTRE) VIA EISLEBEN ROAD TO TERMINUS IN CROSSROADS AND RETURN. F) MITCHELLS PLAIN TERMINUS - MITCHELLS PLAIN RAILWAY STATION BETWEEN TERMINUS IN MITCHELLS PLAIN (TOWN CENTRE) AND THE RAILWAY STATION IN MITCHELLS PLAIN AND RETURN. G) MITCHELLS PLAIN INTERNAL ROUTE LENTEGEUR STATION BUS TERMINUS, LAVENDER ROAD, MERRYDALE ROAD, SNAPDRAGON ROAD, EISLEBEN ROAD, EROS WAY, MITCHELL AVENUE, MORGENSTER ROAD, WESTGATE MALL, MORGENSTER ROAD, DAGBREEK STREET, PARK ROAD, THE CEDARS, WELTEVREDEN, SPINE ROAD, CARAVELLE ROAD, MERRYDALE ROAD, SPINE ROAD, KATDORING STREET 6TH AVENUE 7TH AVENUE, TOWN CENTRE TERMINUS AND RETURN. H) STRANDFONTEIN - BUCK ROAD TERMINUS FROM STRANDFONTEIN (SUBURB OF MITCHELLS PLAIN) VIA STRANDFONTEIN ROAD, FIFTH AVENUE TO BUCK ROAD TERMINUS AND RETURN. I) STRANDFONTEIN - HANOVER PARK TERMINUS FROM STRANDFONTEIN (SUBURB OF MITCHELLS PLAIN) VIA STRANDFONTEIN ROAD, WETTON CIRCLE, LANSDOWNE ROAD TO HANOVER PARK TERMINUS AND RETURN TO STRANDFONTEIN. J) STRANDFONTEIN - MUIZENBERG ***** FROM STRANDFONTEIN (SUBURB OF MITCHELLS PLAIN) VIA BADEN POWELL DRIVE, ROYAL ROAD, BEACH ROAD TO ATLANTIC ROAD TERMINUS, MUIZENBERG AND RETURN VIA THE SAME ROUTE. K) MITCHELLS PLAIN - ATHLONE INDUSTRIA FROM MITCHELLS PLAIN (TOWN CENTRE) VIA WELTEVREDEN ROAD, LANSDOWNE ROAD, VANGUARD DRIVE, NEW TURFHALL ROAD, DAVID STREET, NOLL STREET, ANGELA STREET AND CLAUDE STREET TO ATHLONE INDUSTRIA AND RETURN VIA THE SAME ROUTE. THE FOLLOWING CONDITIONS ARE IMPOSED ON THIS OPERATING LICENCE IN RESPECT OF SCHEDULED BUS SERVICES. THE OPERATING LICENCE IS ISSUED FOR A PERIOD OF FIVE YEARS OR UNTIL THE CURRENT INTERIM CONTRACT IS REPLACED BY A NEGOTIATED CONTRACT (ENTERED INTO BETWEEN THE CITY OF CAPE TOWN AND THE GOLDEN ARROW BUS SERVICES) AS CONTEMPLATED IN SECTION 41 OF THE NATIONAL LAND TRANSPORT ACT (ACT 5 OF 2009), WHICHEVER OCCURS FIRST. WHERE THE INTERIM CONTRACT BETWEEN THE PROVINCIAL GOVERNMENT AND THE OPERATING LICENCE HOLDER (INCLUDING ALL ADDENDUMS TO THIS CONTRACT) IS

No. 35418 581

TERMINATED, THE OPERATING LICENCE WILL BE CANCELLED SUMMARILY. WHERE THE INTERIM CONTRACT IS AMENDED SO AS TO CHANGE THE AUTHORITY CONVEYED BY THE OPERATING LICENCE, OR TO EXTEND THE DURATION OF THE CONTRACT, THE PROVINCIAL REGULATORY ENTITY MUST AMEND THE OPERATING LICENCE ACCORDINGLY. THE SERVICE TO WHICH THE OPERATING LICENCE RELATES MUST BE PROVIDED IN ACCORDANCE WITH THE VEHICLE OPERATOR AGREEMENT ENTERED INTO BETWEEN THE PROVINCIAL GOVERNMENT AND THE OPERATING LICENCE HOLDER. CHARTER SERVICE ********* 1.FROM POINTS WITHIN A RADIUS OF 20 KM FROM THE OPERATOR'S PLACE OF BUSINESS AT CHRISTOPHER STARK ROAD, ATLANTIS TO PLACES SITUATED WITHIN AN AREA WITH A RADIUS OF 240 KILOMETRES AND RETURN. 2.FROM POINTS WITHIN A RADIUS OF 67 KM FROM THE OPERATOR'S PLACE OF BUSINESS AT 103 BOFORS CIRCLE, EPPING INDUSTRIA TO PLACES SITUATED WITHIN AN AREA WITH A RADIUS OF 240 KILOMETRES AND RETURN. 3. FROM POINTS WITHIN THE MAGISTERIAL DISTRICTS OF BELLVILLE, CAPE TOWN, SIMONSTOWN, WYNBERG, GOODWOOD, KUILS RIVER AND BRACKENFELL TO PLACES SITUATED WITHIN AN AREA WITH A RADIUS OF 240 KILOMETRES AND RETURN 4.FROM POINTS WITHIN A RADIUS OF 20KM FROM MAMRE TO PLACES SITUATED WITHIN AN AREA WITH A RADIUS OF 240 KILOMETRES AND RETURN. CONVEYANCE BY TENDER OR CONTRACT: CONVEYANCE UNDERTAKEN AS AND WHEN REQUIRED - THE CONVEYANCE BY CONTRACT OR AGREEMENT WITH ANY INDUSTRIAL OR COMMERCIAL CONCERN ON THE FOLLOWING ROUTES: (A) WITHIN THE MAGISTERIAL DISTRICT OF THE CAPE, BELLVILLE, WYNBERG, GOODWOOD, KUILS RIVER AND SIMONSTOWN OF THE EMPLOYEES IN THE EMPLOY OF SUCH CONCERN BETWEEN RESIDENTIAL AREA AND PLACE OF EMPLOYMENT WITHIN THE MAGISTERIAL DISTRICTS OF THE CAPE, BELLVILLE, WYNBERG, GOODWOOD, KUILS RIVER AND SIMONSTOWN ALONG ANY EXISTING BUS ROUTE OPERATED BY THE HOLDER OR ALONG ANY COMBINATION OF SUCH ROUTES WITH A DEVIATION FROM OR TO POINTS SITUATED ON EXISTING BUS ROUTES TO OR FROM POINTS SITUATED WITHIN A RADIUS OF 3 KM FROM SUCH ROUTES AND RETURN. TIMETABLE: AS AND WHEN REQUIRED. SCALE OF CHARGES: AS CONTRACTED (B) PERSONS ATTENDING SOCIAL FUNCTIONS OR OTHER PLACES OF AMUSEMENT OR SIGHTSEEING TOURS TO PLACES OF INTEREST OR ATTENDING PICNICS AND SPORTS. FROM ANY PLACE SITUATED NOT MORE THAN 2KM FROM ANY OTHER PLACE SITUATED NOT MORE THAN 2 KM FROM AN EXISTING AUTHORISED ROUTE OF THE HOLDER. (C) PERSONS ATTENDING HOSPITALS OR CLINICS FOR THE PURPOSE OF RECEIVING MEDICAL TREATMENT OR UNDERGOING MEDICAL EXAMINATIONS FROM ANY PLACE SITUATED NOT MORE THAN 2 KM FROM ANY EXISTING AUTHORISED ROUTE OR THE HOLDER TO HOSPITALS OR CLINICS SITUATED NOT MORE THAN 2KM FROM AN EXISTING AUTHORISED ROUTE OF THE HOLDER AND RETURN. GENERIC CONDITIONS IMPOSED ON THIS OPERATING LICENCE IN TERMS OF SECTION 57(5) OF THE NLTA 5/2009: A).THAT THE SERVICE AUTHORIZED BY THE OPERATING LICENCE IS PROVIDED WITH

А

VEHICLE THAT IS AT ALL TIMES COMPLIANT WITH THE CONDITIONS OF THE NATIONAL ROAD TRAFFIC ACT (93 OF 1996) AND THE NATIONAL LAND TRANSPORT ACT (ACT 5 OF 2009). B).THAT THE SERVICE AUTHORIZED BY THE OPERATING LICENCES IS AT ALL TIMES PROVIDED IN A MANNER THAT IS SAFE FOR PASSENGERS AND THAT PASSENGERS ARE AT ALL TIMES TREATED WITH RESPECT AND DIGNITY. C).THAT THE OPERATING LICENCE ONLY BE USED IN RESPECT OF THE VEHICLE SPECIFIED THEREIN. D).THE OPERATOR MUST ENSURE THAT THE DRIVER OF THE VEHICLE SPECIFIED IN THE OPERATING LICENCE IS PROPERLY LICENCED AND HOLD THE REQUIRED PROFESSIONAL DRIVING PERMIT (PRDP). E). THAT THE OPERATOR AND HIS OR HER AUTHORISED EMPLOYEES ALWAYS MAINTAIN GOOD RELATIONS WITH THE GOVERNMENT DEPARTMENTS. F). THE OPERATOR OR HIS OR HER AUTHORISED EMPLOYEES MAY NOT THREATEN OR INTIMIDATE ANY PERSON OR FELLOW OPERATORS. G).WHERE THE OPERATOR OR HIS OR HER AUTHORISED EMPLOYEES IS INVOLVED IN VIOLENT CONFRONTATIONS, THE OPERATING LICENCE WILL BE SUMMARILY CANCELLED USING THE PROVISIONS OF SECTION 79 OF THE NLTA. H).THE OPERATOR AND HIS OR HER AUTHORISED EMPLOYEES MAY NOT DISRUPT ANY GOVERNMENT MEETINGS. I). THE VEHICLE SPECIFIED IN THIS OPERATING LICENCE IS REGISTERED IN THE NAME OF THE OPERATING LICENCE HOLDER J).A DUPLICATE ORIGINAL OPERATING LICENCE MARKED "FOR THE FILE" HAS BEEN ISSUED FOR THE SAME VEHICLE. THE SERIAL NUMBER OF THIS FACE VALUE DOCUMENT IS 3440602. THIS DUPLICATE DOCUMENT MUST BE KEPT IN A SAFE PLACE BY THE OPERATOR (NOT IN THE VEHICLE) AND CANNOT BE USED TO PROVIDE ANY FORM OF PUBLIC TRANSPORT SERVICE. K.WHERE THE ORIGINAL OPERATING LICENCE "MARKED FOR THE VEHICLE" IS LOST OR DAMAGED, THE HOLDER MUST IMMEDIATELY APPLY FOR A DUPLICATE OPERATING LICENCE. THE DUPLICATE ORIGINAL OPERATING LICENCE MARKED "FOR THE FILE" MAY HOWEVER BE USED BY THE OPERATOR DURING COURT CASES TO SHOW THAT THE VEHICLE IS LINKED TO A VALID OPERATING LICENCE. L).WHERE THE DUPLICATE ORIGINAL OPERATING LICENCE MARKED "FOR THE FILE" TS USED TO PROVIDE A PUBLIC TRANSPORT SERVICE WITH A VEHICLE NOT SPECIFIED THEREIN (DIFFERENT REGISTRATION, CHASSIS OR ENGINE NUMBER), THE OPERATING LICENCE WILL BE SUMMARILY WITHDRAWN USING THE PROVISIONS OF SECTION 79 OF THE NATIONAL LAND TRANSPORT ACT (ACT NO.5 OF 2009). IN SUCH CASES, THE OPERATOR WILL HAVE TO SURRENDER BOTH ORIGINAL OPERATING LICENCES AS WELL AS DISTINGUISHING MARKS RELATING TO THE SERVICE. OP.8246980. (2) G.A.B.S. (PTY) LTD ID NO 920123407. (3) DISTRICT: GANYESA. POSTAL ADDRESS: P.O. BOX 1795, CAPE TOWN, 8000. (4) NEW APPLICATION. (5) 1 X 91 PASSENGERS. (6) THE CONVEYANCE OF PERSONS ON A PARTICULAR BUS ROUTE. (7) AUTHORITY: BUS ROUTES: ******* PASSENGERS AND THEIR PERSONAL EFFECTS, LUGGAGE AND PARCELS WITHIN THE MAGISTERIAL DISTRICTS OF THE CAPE, WYNBERG, BELLVILLE, SIMONSTOWN, GOODWOOD AND KUILSRIVER AND PASSENGERS AND THEIR PERSONAL EFFECTS, LUGGAGE AND

PARCELS OVER THE FOLLOWING ROUTES CITY - BLOUBERG - MELKBOSSTRAND - FROM RIEBEECK STREET, ADDERLEY STREET, HEERENGRACHT, HERTZOG BOULEVARD, PIROW STREET, NATIONAL ROAD, MARINE DRIVE, PAARDEN ISLAND ROAD, CARLISLE STREET, NEPTUNE STREET, SERVICE ROAD, SECTION STREET, KOEBERG ROAD TO KILLARNEY, THEN BLOUBERG MAIN ROAD, OTTO DU PLESSIS DRIVE, SIR DAVID BAIRD DRIVE, BLOUBERG, THEN ALONG SIR BAIRD DRIVE, OTTO DU PLESSIS DRIVE, 11TH AVENUE (MELKBOSSTRAND), MOSTERT STREET, TO TERMINUS ΤN 6TH AVENUE: RETURNING VIA 6TH AVENUE, OTTO DU PLESSIS DRIVE, THEN SAME ROUTE AS FAR AS HEERENGRACHT, HANS STRIJDOM AVENUE, LONG STREET TO RIEBEECK STREET. SCOTTSDENE (KRAAIFONTEIN) - HOCROFT FARM - DURBANVILLE FROM SCOTTSDENE (KRAAIFONTEIN) ALONG THE OLD PAARL ROAD LEFT INTO AND ALONG THE FISANTEKRAAL - AGTER PAARL ROAD THEN LEFT INTO AND ALONG THE MALMESBURY - DURBANVILLE ROAD TO A TERMINAL POINT IN DURBANVILLE. RETURN VIA THE SAME ROUTE. BELLVILLE STATION - KRAAIFONTEIN - SCOTTSDENE AND DE NOVO FROM BLANCKENBERG STREET AND/OR CHARL MALAN STREET ALONG RAILWAY STREET. WILSHAMER STREET, CHARL MALAN STREET, DURBAN STREET, VOORTREKKER ROAD, OLD PAARL ROAD, AS FAR AS DE NOVO - RETURNING VIA OLD PAARL ROAD, VOORTREKKER ROAD, DURBAN STREET, RAILWAY STREET, BLANCKENBERG STREET AND WILSHAMMER STREET TO CHARL MALAN STREET. BELLVILLE STATION - BLACKHEATH - LAYMORE FARM ***** FROM BELLVILLE STATION, VIA SOUTH STREET, BLANCKENBERG STREET, WILSHAMMER STREET, CHARL MALAN STREET, VOORTREKKER ROAD, STRAND ROAD, STATION ROAD ΤO KUILS RIVER STATION, RETURNING TO STRAND ROAD AND CONTINUING AS FAR AS: A. JUNCTION OF WIMBLEDON ROAD, THEN ALONG WIMBLEDON ROAD TO B.M.C. MOTOR COMPANY WORKS, RETURNING VIA SAME ROUTE TO BELLVILLE STATION. B. LAYMORE FARM, RETURNING VIA SAME ROUTE TO BELLVILLE STATION. EERSTE RIVER - KLEINVLEI ***** FROM EERSTE RIVER STATION VIA THE STRAND ROAD THEN ALONG KLEINVLEI STREET AND KEEROM STREET TO A POINT AT THE END OF THE EXISTING KEEROM STREET NEAR ITS INTERSECTION WITH PROTEA AVENUE. RETURN VIA THE SAME ROUTE TO EERSTE RIVER STATION. MOWBRAY - CALTEX REFINERY - POTSDAM FROM MOWBRAY VIA DURBAN ROAD, KLIPFONTEIN ROAD, ATHLONE, KLIPFONTEIN ROAD. VANGUARD DRIVE, GUNNERS CIRCLE, VANGUARD DRIVE AND BOUNDARY ROAD AND MALMESBURY NATIONAL ROAD (N7), TO CALTEX (AFRICA) LIMITED REFINERY AND POTSDAM. KILLARNEY - NUCLEAR POWER STATION AT DUINEFONTEIN

FROM THE CAMBRIDGE HOTEL, MILNERTON VIA KOEBERG ROAD TO KILLARNEY THEN VIA BLOUBERG MAIN ROAD, OTTO DU PLESSIS DRIVE, SIR DAVID BAIRD DRIVE, BLOUBERG THEN ALONG SIR DAVID BAIRD DRIVE, OTTO DU PLESSIS DRIVE, 11TH AVENUE (MELKBOSSTRAND) MOSTERT STREET AS FAR AS MELKBOSSTRAND TERMINUS IN 6TH AVENUE THEN ALONG THE DUINEFONTEIN ROAD AS FAR AS THE NUCLEAR POWER STATION AT DUINEFONTEIN. RETURN VIA THE SAME ROUTE. HANOVER PARK - FIRGROVE (DIRECT) ***** FROM FIRGROVE STATION ROAD, INTO VOORTREKKER ROAD PASS FAURE STATION, LEFT INTO THE STELLENBOSCH NATIONAL ROAD, RIGHT INTO OLD STRAND ROAD, LEFT INTO THE KUILS RIVER NATIONAL ROAD, RIGHT INTO THE SWARTKLIP ROAD, OVER THE RAILWAY CROSSING TO CROSSROADS AT PHILIPPI. ALONG LANSDOWNE ROAD INTO HANOVER PARK AVENUE, SURRAN ROAD, STONELANDS ROAD, LONSTON ROAD, TO A TERMINAL POINT IN LANSPORT ROAD, HANOVER PARK TERMINUS. RETURN VIA THE SAME ROUTE. FIRGROVE - HANOVER PARK (VIA COAST ROAD) FROM FIRGROVE STATION VIA OLD STRAND ROAD LEFT INTO AND ALONG STELLENBOSCH ROAD OVER NATIONAL ROAD (N2) BRIDGE INTO THE COASTAL ROAD (BADEN POWELL DRIVE) RIGHT INTO AND ALONG SWARTKLIP ROAD LEFT INTO LANSDOWNE ROAD RIGHT INTO HEIN ROAD LEFT INTO LANSDOWNE ROAD AS FAR AS HANOVER PARK TERMINUS. RETURN VIA THE SAME ROUTE. DASSENBERG - KILLARNEY FROM DASSENBERG - SIDING AND CHATSWORTH ALONG THE LOCAL ROAD TO ITS INTERSECTION WITH CAPE TOWN/MALMESBURY NATIONAL ROAD (N7) ALONG THE NATIONAL ROAD TO ITS INTERSECTION WITHIN THE ROAD LEADING TO POTSDAM. THROUGH POTSDAM TO AN INTERCHANGE POINT AT KILLARNEY. RETURN VIA SAME ROUTE. KILLARNEY - HANOVER PARK ***** FROM KILLARNEY VIA KOEBERG ROAD, PLATTERKLOOF ROAD, MALMESBURY NATIONAL ROAD (N7), VANGUARD DRIVE, HEIN ROAD AND LANSDOWNE ROAD TO HANOVER PARK TERMINUS. RETURN VIA SAME ROUTE. DASSENBERG SIDING - CAPE TOWN VIA NATIONAL ROAD FROM DASSENBERG SIDING VIA CHATSWORTH AND GROENRIVIER ONTO AND ALONG THE NATIONAL ROAD (N7), KOEBERG ROAD, VOORTREKKER ROAD, ALBERT ROAD, RUSSEL STREET, SIR LOWRY ROAD, PIROW STREET OVER PIROW BRIDGE TO TERMINAL POINT ON THE CAPE TOWN GOLDEN ACRE. RETURN VIA THE SAME ROUTE, SUBJECT TO THE CONDITION THAT ON THE FORWARD JOURNEY TO CAPE TOWN NO PASSENGERS BE PICKED UP ALONG THE NATIONAL ROAD (N7) AND ON THE RETURN JOURNEY FROM CAPE TOWN NO PASSENGERS BE SET DOWN ALONG THE NATIONAL ROAD (N7). MALMESBURY ROUTE DESCRIPTION: ***** A) MALMESBURY VIA ABBOTSDALE/KILLARNEY - CAPE TOWN * * * * * * * * * DEPART MALMESBURY TERMINUS IN ZAMIA STREET, LEFT JAKARANDA, LEFT UNKNOWN

STREET, LEFT IRIS, RIGHT GARDENIA, RIGHT HANEKOM, LEFT LEEUBEKKIE, LEFT HIVICUS, RIGHT GARDENIA, LEFT FRAISIA, LEFT ACRELAAN, RIGHT JAKARANDA, RIGHT ACACIA, LEFT DISIA, RIGHT ABBOTSDALE ROAD, LEFT N7, RIGHT POTSDAM, KOEBERG ROAD, (VIA KILLARNEY) KOEBERG ROAD, RIGHT VOORTREKKER ROAD, RIGHT AROUND SALT RIVER TRAFFIC CIRCLE INTO ALBERT ROAD, NEWMARKET ROAD, STRAND STREET EXT., LEFT BUITEKANT STREET TO CAPE TOWN, GOLDEN ACRE. B) CAPE TOWN - MALOMESBURY VIA KILLARNEY/ABBOTSDALE DEPART FROM CAPE GOLDEN ACRE, TO BUITEKANT STREET RIGHT STRAND STREET EXT, NEWMARKET ROAD, ALBERT ROAD, INTO SALT RIVER TRAFFIC CIRCLE ARUND LEFT VOORTREKKER ROAD, LEFT KOEBERG ROAD (VIA KILLARNEY) KOEBERG ROAD, POTSDAM, LEFT N7 RIGHT ABBOTDALE ROAD, LEFT DISIA, RIGHT ACACIA, LEFT JAKARANDA, LEFT ACRELAAN RIGHT FRAISIA RIGHT GARDENIA LEFT HIVICUS, RIGHT LEEUBEKKIE RIGHT HANEKOM LEFT GARDENIA, LEFT IRIS, RIGHT UNKNOWN STREET, RIGHT JAKARANDA, RIGHT ZAMIA STREET, TO MALMESBURY TERM. C) CAPE TOWN - WESBANK (MALMESBURY) VIA KILLARNEY/ABBOTSDALE DEPART FROM CAPE TOWN TO BUITEKANT STREET RIGHT, RIGHT STRAND STREET EXT., NEWMARKET ROAD, ALBERT ROAD, INTO SALT RIVER TRAFFIC CIRCLE AROUND LEFT VOORTREKKER ROAD, LEFT KOEBERG (VIA KILLARNEY) KOEBERG ROAD, POTSDAM, LEFT N7 RIGHT ABBOTSDALE ROAD, LEFT DISIA, RIGHT ACACIA, LEFT JAKARANDA, LEFT ACRELAAN, RIGHT FRAISIA, RIGHT GARDENIA, LEFT HIVICUS, RIGHT LEEUBEKKIE, RIGHT HANEKOM, LEFT GARDENIA, LEFT IRIS, RIGHT UNKNOWN STREET, RIGHT JAKARANDA, RIGHT ZAMIA STREET, IN VIA MALMESBURY TERM VIA IRIS ROAD, ALPHA, RIGHT MYRTLE ROAD, RIGHT THEN WESTBANK PARKING AREA. D) WESBANK (MALMESBURY) - CAPE TOWN VIA ABBOTSDALE/KILLARNEY DEPART FROM WESBANK PARKING AREA, THEN LEFT MYRTLE ROAD, RIGHT ALPHA, TRTS ROAD VIA MALMESBURY TERMINUS IN ZAMIA STREET, LEFT JAKARANDA, LEFT UNKNOWN STREET, LEFT IRIS, RIGHT GARDENIA, RIGHT HANEKOM, LEFT LEEUBEKKIE, LEFT HIVICUS, RIGHT GARDENIA, LEFT FRAISIA, LEFT ACRELAAN, RIGHT JAKARANDA, RIGHT ACACIA, LEFT DISIA, RIGHT ABBOTSDALE ROAD, LEFT N7, RIGHT POTSDAM, KOEBERG ROAD, (VIA KILLLARNEY) KOEBERG ROAD, RIGHT VOORTREKKER ROAD, RIGHT AROUND SALT RIVER TRAFFIC CIRCLE INTO ALBERT ROAD, NEWMARKET ROAD, STRAND STREET EXT., LEFT BUITEKANT STREET TO CAPE TOWN GOLDEN ACRE. E) MALMESBURY - A.D.E. VIA ABBOTSDALE/KALBASKRAAL/ATLANTIS IND DEPART MALMESBURY TERMINUS IN ZAMIA STREET, LEFT JAKARANDA, LEFT UNKNOWN STREET, LEFT IRIS, RIGHT GARDENIA, RIGHT HANEKOM, LEFT LEEUBEKKIE, LEFT HIVICUS, RIGHT GARDENIA, LEFT FRAISIA, LEFT ACRELAAN, RIGHT JAKARANDA, RIGHT ACACIA, LEFT DISIA, RIGHT ABBOTSDALE ROAD, LEFT N7, LEFT INTO KALBASKRAAL ROAD, THEN RETURN VIA KALBASKRAAL ROAD TOWARDS N7, THEN TURN LEFT ONTO N7, RIGHT KLEIN DASSENBERG DRIVE, RIGHT MELKBOS (ATLANTIS IND), LEFT CHRISTOPHER STARKE, THEN ACROSS CHAREL UYS INTO CHRISTOPHER STARKE, LEFT JOHN VAN NIEKERK, THEN OVER CHAREL UYS INTO JOHAN VAN NIEKERK, THEN RIGHT NEIL HARE, RIGHT CHARLES PIERS, RIGHT VIA WILLIAM GOURLAY TO A.D.E. F) A.D.E. MALMESBURY VIA ATLANTIS IND/KALBASKRAAL/ABBOTSDALE DEPART FROM A.D.E. TO GOURLAY WILLIAM VIA LEFT CHARLES PIERS, LEFT NEIL HARE, THEN LEFT JOHN VAN NIEKERK, INTO CHAREL UYS, THEN OVER JOHAN VAN

NIEKERK, CHRISTOPHER STARKE, INTO CHAREL UYS, THEN CHRISTOPHER STARKE, RIGHT (ATLANTIS IND) MELKBOS LEFT KLEIN DASSENBERG DRIVE, LEFT N7 ONTO TURN RIGHT N7 RIGHT TOWARDS KALBASKRAAL ROAD, VIA THEN RETURN RIGHT ABBOTSDALE ROAD, LEFT DISIA, RIGHT ACACIA, LEFT JAKARANDA, LEFT ACRELAAN, RIGHT FRAISIA, RIGHT GARDENIA, LEFT HIVICUS, RIGHT LEEUBEKKIE RIGHT HANEKOM, LEFT GARDENIA, LEFT IRIS, RIGHT UNKNOWN STREET, JAKARANDA, RIGHT ZAMIA STREET, TO MALMESBURY TERM. G) MALMESBURY VIA ABBOTSDALE/KALBASKRAAL/KILLARNEY - CAPE TOWN DEPART MALMESBURY TERMINUS IN ZAMIA STREET, LEFT JAKARANDA, LEFT UNKNOWN STREET, LEFT IRIS, RIGHT GARDENIA, RIGHT HANEKOM, GARDENIA, RIGHT HANEKOM, LEFT LEEUBEKKIE, LEFT HIVICUS, RIGHT GARDENIA, LEFT FRAISIA, LEFT ACRELAAN, RIGHT JAKARANDA, RIGHT ACACIA, LEFT DISIA, RIGHT ABBOTSDALE ROAD, LEFT Ν7, RIGHT POTSDAM, KOEBERG ROAD, (VIA KILLARNEY) KOEBERG ROAD, RIGHT VOORTREKKER ROAD, RIGHT AROUND SALT RIVER TRAFFIC CIRCLE INTO ALBERT ROAD. NEWMARKET ROAD, STRAND STREET EXT., LEFT BUITEKANT STREET TO CAPE TOWN GOLDEN ACRE. H) CAPE TOWN - MALMESBURY VIA KILLARNEY / KALBASKRAAL / ABBOTSDALE DEPART FROM CAPE TOWN GOLDEN ACRE TO BUITEKANT STREET, RIGHT STRAND STREET, EXT NEWMARKET ROAD, ALBERT ROAD, INTO SALT RIVER TRAFFIC CIRCLE AROUND LEFT VOORTREKKER ROAD, LEFT KOEBERG ROAD, (VIA KILLARNEY) KOEBERG ROAD, POTSDAM LEFT N7 RIGHT ABBOTSDALE ROAD, LEFT DISIA LEFT JARKANDA, RIGHT ACRELAAN, RIGHT FRAISIA, RIGHT GARDENIA LEFT HIVICUS, RIGHT LEEUBEKKIE, RIGHT HANEKOM, LEFT GARDENIA, LEFT IRIS RIGHT UNKNOWN STREET, RIGHT JAKARANDA, RIGHT ZAMIA STREET, TO MALMESBURY TERM. I) MALMESBURY - PHILIDELHIA ***** DEPART MALMESBURY TERMINUS VIA MALMESBURY MAIN ROAD, LEFT OLD MAMRE/DARLING ROAD, LEFT PHILAPDELPHIA ROAD TO PHILADELPHIA TERMINUS. J) PHILADELPHIA - MALMESBURY DEPART FROM RIGHT PHILAPDELPHIA ROAD TO PHILADELPHIA TERMINUS, RIGHT OLD MAMRE/DARLING ROAD, MALMESBURY TERMINUS VIA MALMESBURY MAIN ROAD. K) MALMESBURY - DASSENBERG VIA ABBOTSDALE/KALBASKRAAL DEPART MALMESBURY TERMINUS IN ZAMIA STREET, LEFT JAKARANDA, LEFT UNKNOWN STREET, LEFT IRIS, RIGHT GARDENIA, RIGHT HANEKOM, LEFT LEEUBEKKIE, LEFT HIVICUS, RIGHT GARDENIA, LEFT FRAISIA, LEFT ACRELAAN, RIGHT JAKARANDA, RIGHT ACACIA, LEFT DISIA, RIGHT ABBOTSDALE ROAD, RIGHT N7 LEFT DASSENBERG MAIN ROAD TO DASSENBERG TERMINUS L) DASSENBERG - MALMESBURY ***** DEPART FROM DASSENBERG TERM TO DASSEBERG MAIN ROAD, RIGHT DARLING ROAD/OLD MAMRE INTO MALMESBURY ROAD, VIA MALMESBURY. M) MALMESBURY - DASSENBERG

DEPART MALMESBURY TERMINUS VIA MALMESBURY ROAD LEFT INTO OLD MAMRE / DARLING ROAD, LEFT DASSENBERG MAIN ROAD TO DASSENBERG TERMINUS. N) CHATSWORTH VIA DASSENBERG - MALMESBURY DEPART CHATSWORTH TERMINUS IN QUEENS ROAD, LEFT HUDSONSEN ROAD, RIGHT 1ST AVENUE, LEFT MALMESBURY ROAD, RIGHT LINKS, RIGHT MOUNTVIEW ROAD, RIGHT 2ND AVENUE, LEFT ABBOT STREET, RIGHT 5TH AVENUE INTO CHATSWORTH MAIN ROAD, LEFT DASSENBERG MAIN ROAD, LEFT N7, VIA MALMESBURY ROAD TO MALMESBURY TERMINUS. O) MALMESBURY - CHATSWORTH VIA DASSENBERG DEPART FROM MALMESBURY TERMINUS TO MALMESBURY ROAD VIA N7 RIGHT DASSENBERG MAIN ROAD, RIGHT CHARTWORTH MAIN ROAD, INTO 5TH AVENUE, LEFT ABBOT STREET. RIGHT 2ND AVENUE LEFT MOUNTVIEW ROAD LEFT LINKS, LEFT MALMESBURY ROAD, RIGHT 1ST AVENUE, LEFT HUDSONSEN ROAD, RIGHT QUEENS ROAD, IN CHATWORTH TERM. P) DARLING - MALMESBURY ****************** DEPART DARLING TERMINUS IN 17TH AVENUE, LEFT DURBAN ROAD, LEFT CALEDON, RIGHT CHURCH STREET, LEFT INTO OLD MAMRE/DARLING STREET, LEFT MALMESBURY ROAD TO TERMINUS. Q) MALMESBURY - DARLING **** DEPART FROM TERMINUS TO MALMESBURY RIGHT DARLING/OLD MAMRE INTO RIGHT CHURCH STREET LEFT CALEDON, RIGHT DURBAN ROAD, RIGHT 17TH AVENUE DARLING TERMINUS. MALMESBURY - CAPE TOWN ****** NOT MORE THAN 15 RESIDENTS OF MALMESBURY AND KALBASKRAAL AND RESIDENTS OF MALMESBURY, ABBOTSDALE, KALBASKRAAL AND VAN SCHOORSDRIF - EMPLOYED OR AT SCHOOL IN CAPE TOWN AND VICINITY - BETWEEN WESBANK, MALMESBURY AND THE STATION DECK, CAPE TOWN VIA - THE SAME ROUTE. ABBOTSDALE - CAPE TOWN FROM MALMESBURY ALONG NATIONAL ROAD, AS FAR AS ROAD LEADING TO ABBOTSDALE, THEN THROUGH ABBOTSDALE AND KALBASKRAAL BACK INTO AND ALONG THE NATIONAL ROAD, TYGERVALLEY ROAD, KOEBERG ROAD, THROUGH MILNERTON AND BROOKLYN INTO MAITLAND THEN VIA VOORTREKKER ROAD, ALBERT ROAD, RUSSEL STREET, SIR LOWRY ROAD AND PIROW STREET, TO TERMINAL POINT ON THE CAPE TOWN STATION DECK. RETURNING VIA THE SAME ROUTE AS FAR AS THE TERMINAL POINT IN ABBOTSDALE, THEN BACK ONTO AND ALONG THE OLD CAPE TOWN/MALMESBURY ROAD INTO MALMESBURY. PHILADELPHIA - CAPE TOWN ***** FROM MALMESBURY ALONG THE OLD MALMESBURY/CAPE TOWN ROAD AS FAR AS THE ROAD LEADING INTO ABBOTSDALE - RETURNING TO MALMESBURY VIA THE SAME ROUTE AND THEN VIA NATIONAL ROAD, THROUGH PHILADELPHIA TO VAN SCHOORSDRIFT, THEN VIA STEELWATER AND KALKFONTEIN, BACK ONTO AND ALONG THE NATIONAL ROAD AND KOEBERG ROAD, THROUGH MILNERTON INTO MAITLAND, THEN VIA VOORTREKKER ROAD, ALBERT ROAD, RUSSEL STREET, SIR LOWRY ROAD AND PIROW STREET TO TERMINAL

POINT ON THE CAPE TOWN STATION DECK. RETURNING VIA THE SAME ROUTE AS FAR THE TERMINAL POINT IN ABBOTSDALE THEN BACK ONTO AND ALONG THE NATIONAL ROAD INTO MALMESBURY. KALBASKRAAL - CAPE TOWN ****** FROM MALMESBURY ALONG OLD MALMESBURY/CAPE TOWN ROAD INTO ABBOTSDALE THEN RETURNING TO AND ALONG SAME ROAD THROUGH KALBASKRAAL ONTO AND ALONG THE NATIONAL ROAD, TIGERVALLEY ROAD AND KOEBERG ROAD, THROUGH MILNERTON INTO MAITLAND THEN VIA VOORTREKKER ROAD, ALBERT ROAD, RUSSEL STREET, SIR LOWRY ROAD, PIROW STREET TO TERMINAL POINT ON THE CAPE TOWN STATION DECK. RETURNING VIA THE SAME ROUTE. MALMESBURY - CAPE TOWN (NATIONAL ROAD) ****** FROM MALMESBURY ALONG NATIONAL ROAD AND KOEBERG ROAD, THROUGH MILNERTON INTO MAITLAND THEN VIA VOORTREKKER ROAD, ALBERT ROAD, RUSSEL STREET, SIR LOWRY ROAD, PIROW STREET TO TERMINAL POINT ON THE CAPE TOWN STATION DECK. RETURN VIA THE SAME ROUTE. MAMRE - CAPE TOWN (VIA PELLA) -********************** FROM MAMRE VIA MAMRE LOCAL ROAD, DARLING ROAD AND MISSION ROAD TO PELLA, BACK ONTO AND ALONG THE DARLING ROAD AND CAPE TOWN/MALMESBURY NATIONAL ROAD, ALONG NATIONAL ROAD AND KOEBERG ROAD THROUGH POTSDAM, KILLARNEY, MILNERTON AND BROOKLYN ONTO VOORTREKKER ROAD, NEWMARKET STREET, RUSSEL STREET, SIR LOWRY ROAD, PIROW STREET, OVER PIROW BRIDGE TO TERMINAL POINT ON CAPE TOWN STATION DECK. RETURN VIA THE SAME ROUTE. MAMRE - CAPE TOWN VIA PELLA, PAARL/CAPE TOWN AND MALMESBURY/CAPE TOWN NATIONAL ROAD: ** FROM MAMRE VIA LOCAL ROAD, DARLING ROAD AND MISSION ROAD INTO PELLA, THEN VIA DARLING ROAD, MALMESBURY/CAPE TOWN NATIONAL ROAD, PAARL/CAPE TOWN NATIONAL ROAD, KOEBERG ROAD, VOORTREKKER ROAD, ALBERT ROAD, NEWMARKET STREET, RUSSEL STREET, SIR LOWRY ROAD, PIROW STREET OVER PIROW BRIDGE TO CAPE TOWN STATION DECK. RETURN VIA THE SAME ROUTE. MAMRE - CAPE TOWN (VIA MELKBOSSTRAND) FROM MAMRE VIA MAMRE LOCAL ROAD AND DARLING ROAD TO ITS INTERSECTION WITH CAPE TOWN/DARLING ROAD, ALONG MELKBOSSTRAND/DARLING ROAD TO MELKBOSSTRAND, THEN ALONG THE COAST ROAD TO BLOUBERGSTRAND, THEN VIA KILLARNEY, MILNERTON AND BROOKLYN ONTO VOORTREKKER ROAD AT MAITLAND, CONTINUING ALONG VOORTREKKER ROAD, ALBERT ROAD, NEWMARKET STREET, RUSSEL STREET, SIR LOWRY ROAD, PIROW STREET OVER PIROW BRIDGE TO TERMINAL POINT ON THE CAPE TOWN STATION DECK. RETURN VIA THE SAME ROUTE. MAMRE - CAPE TOWN (VIA DASSENBERG, CHATSWORTH AND ADDERLEY ROAD) FROM MAMRE VIA SAXONWORLD, CHATSWORTH AND DASSENBERG ONTO NATIONAL ROAD, THEN VIA PHILADELPHIA, ADDERLEY ROAD, DURBANVILLE, BELLVILLE, VOORTREKKER ROAD, ALBERT ROAD, NEWMARKET STREET, RUSSEL STREET, SIR LOWRY ROAD, PIROW STREET OVER PIROW BRIDGE TO TERMINAL POINT ON THE CAPE TOWN STATION DECK. RETURN VIA THE SAME ROUTE. DARLING - MAMRE - CAPE TOWN (VIA PAARDEN EILAND) FROM TERMINAL POINT AT THE ENTRANCE TO THE TOWNSHIP AT DARLING, THROUGH MAMRE ALONG DARLING ROAD TO ITS JUNCTION WITH THE MALMESBURY/CAPE TOWN

No. 35418 589

NATIONAL ROAD, THEN VIA POTSDAM, KILLARNEY, MILNERTON, KOEBERG ROAD, WYATT STREET (PAARDEN EILAND) SECTION STREET, MARINE DRIVE, TABLE BAY BOULEVARD (WOODSTOCK), LOWER CHURCH STREET, NEW MARKET STREET, RUSSEL STREET, SIR LOWRY ROAD, PIROW STREET, PIROW BRIDGE TO TERMINAL POINT ON CAPE TOWN STATION DECK. RETURN VIA THE SAME ROUTE. NYANGA/GUGULETU TO CALTEX REFINERY/POTSDAM FROM NYANGA TERMINUS VIA GUGULETU AND ROADS NY6 AND NY1 TO KLIPFONTEIN ROAD THEN VIA: (A) VANGUARD DRIVE (AND LANGA) AND GUNNERS CIRCLE; AND/OR (B) NYANGA WEST ROAD, BOUNDARY ROAD, VANGUARD DRIVE, MALMESBURY NATIONAL ROAD TO CALTEX (AFRICA) LIMITED REFINERY AND POTSDAM AND RETURN VIA THE SAME ROUTE. MFULENI TO KUILS RIVER STATION VIA BLACKHEATH STATION: ROUTE A:- FROM MFULENI TOWNSHIP VIA UNNAMED ACCESS ROAD. FROM TOWNSHIP, UNNAMED ROAD, UNNAMED ROAD, UNNAMED ROAD, UNNAMED ROAD, UNNAMED ROAD, UNNAMED ROAD, MAIN ROAD, CAMPAGNE STREET, FABRIEK STREET, UNNAMED ROAD, SAMMY ROAD, STATION ROAD. RETURN VIA THE SAME ROUTE. ROUTE B - MFULENI TO KUILS RIVER STATION VIA NOOIENSFONTEIN ROAD - FROM MFULENI TOWNSHIPS VIA UNNAMED ROAD. FROM TOWNSHIPS, UNNAMED ROAD, NOOIENSFONTEIN ROAD, RAILWAY BRIDGE, DE KUILERN STREET, MURRAY STREET, UNNAMED ROAD, SAMMY ROAD, STATION ROAD. RETURN VIA THE SAME ROUTE. ROUTE C: - MFULENI - NYANGA AND GUGULETU - FROM MFULENI VIA UNNAMED ROAD, THEN ALONG OLD STRAND - CAPE TOWN ROAD TO ITS JUNCTION WITH NATIONAL ROAD N2 AT SWARTKLIP JUNCTION. THEN VIA NATIONAL ROAD N2 AS FAR AS BORCHARDS QUARRY ROAD. THEN ALONG BORCHARDS QUARRY ROAD, NY108, OWEN DRIVE, MILLERS STREET, ZWELITSHA DRIVE, SITHANDATU AVENUE, TERMINUS STREET, NY78, NY1, NY109 TO TERMINUS AT HEIDEVELD STATION. RETURN JOURNEY VIA THE SAME ROUTE. ROUTE D - MFULENI - FAURE - FROM MFULENI VIA UNNAMED ROAD THEN ALONG OLD CAPE TOWN - STRAND ROAD AS FAR AS FAURE. RETURN VIA THE SAME ROUTE. KHAYELITSHA - SOMERSET WEST ***** FROM KHAYELITSHA BUS TERMINUS VIA KHAYELITSHA, LINK ROAD TO SITE C (SITE SERVICE CAMP), THROUGH SITE C TO SWARTKLIP ROAD, RIGHT ONTO KUILS RIVER FREEWAY, ONTO N2 TOWARDS SOMERSET WEST, LEFT R44, RIGHT MAIN ROAD, RIGHT CHURCH STREET TO SOMERSET WEST BUS TERMINUS. RETURN OVER THE REVERSE OF THE ABOUT ROUTE. ATLANTIS ****** A) ATLANTIS - SAXONSEA (INTERNAL) ***** FROM C/O STARKE AND C. UYS VIA C UYS, KERRIA STREET, GARDENIA STREET, OVER CHAREL UYS STREET INTO GARDENIA STREET, GROSVENORE, PALMER, MEERMIN, REYGERSDAL, CHAREL UYS, SAMPSON RIGHT AROUND WESFLEUR, ANNA LANE VIA GROSVENOR TO SAXONSEA TERMINUS AND RETURN. B) ATLANTIS - CNR HEIN AND KLIPFONTEIN ROAD, CAPE TOWN METROPOLITAN AREA ** DEPART SAXONSEA TERMINUS, GROSVENOR, ANNA LANE, BRUTUS, CHAREL UYS, REYGERSDAL, MEERMIN, PALMER AVENUE, GROSVENOR INTO GARDENIA, KERRIA, CHAREL

UYS, DASSENBERG DRIVE, WESTCOAST ROAD, BLAAUWBERG (VIA TABLE VIEW SHOPPING CENTRE), KOEBERG ROAD, (VIA KILLARNEY TERMINUS), MONTAGUE DRIVE, BOSMANDAM ROAD, N7, VANGUARD DRIVE, KLIPFONTEIN ROAD, HEINS ROAD, LANSDOWNE ROAD, OTTERY ROAD, LONEDOWN ROAD, STONELANDS ROADS, SURREN ROAD, HANOVER PARK TERMINUS AND RETURN. C) ATLANTIS (WESFLEUR) - MAMRE AND RETURN FROM A.D.E. VIA WILLIAM GOURLAY, CHARLES PIERS, NIEL HARE ROAD, JOHN VAN NIEKERK STREET, CHAREL UYS DRIVE, CHRISTOPHER STARKE, CHAREL UYS DRIVE, OLD MAMRE/DARLING ROAD, MAMRE MAIN ROAD, AROUND TRAFFIC CIRCLE, ENON ROAD, PARADISE ROAD, SILVERSTREAM ROAD, TO CNR. OLD MAMRE/DARLING ROAD AND RETURN. D) ATLANTIS (WESFLEUR) - MALMESBURY AND RETURN FROM A.D.E. VIA WILLIAM GOURLAY, CHARLES PIERS, NIEL HARE ROAD, JOHN VAN NIEKERK STREET, CHAREL UYS, JOHAN VAN NIEKERK STREET, CHRISTOPHER STARKE, CHAREL UYS, MELKBOS STREET (ATLANTIS INDUSTRIA), KLEIN DASSENBERG DRIVE, Ν7 TOWARDS KALBASKRAAL ROAD, ONTO KALBASKRAAL ROAD, N7, ABBOTSDALE ROAD, DISIA STREET, ACACIA STREET, JAKARANDA STREET, ACRELAAN, FRAISIA STREET, GARDENIA STREET, HIVICUS STREET, LEEUBEKKIE STREET, HANEKOM STREET, GARDENIA STREET, IRIS STREET, JAKARANDA STREET, ZAMIA STRAAT, MALMESBURY TERMINUS AND RETURN. TO AND FROM MITCHELLS PLAIN ********************** A) MITCHELLS PLAIN - NYANGA STATION ******************************* FROM THE TERMINUS IN MITCHELLS PLAIN (TOWN CENTRE), EISLEBEN ROAD OR WELTEVREDEN ROAD, LANSDOWNE ROAD, DUINEFONTEIN ROAD, NYANGA STATION AND RETURN. B) MITCHELLS PLAIN - MANNENBERG TERMINUS MITCHELLS PLAIN TERMINUS (TOWN CENTRE), EISLEBEN ROAD OR WELTEVREDEN ROAD, LANSDOWNE ROAD, VYGEKRAAL STREET, MANENBERG TERMINUS AND RETURN. C) MITCHELLS PLAIN - BLUE WATERS HOLIDAY RESORT FROM TERMINUS IN MITCHELLS PLAIN (TOWN CENTRE), VIA SWARTKLIP ROAD TO THE MUNICIPAL OFFICE IN BLUE WATERS HOLIDAY RESORT AND RETURN. D) MITCHELLS PLAIN - SWARTKLIP INDUSTRIA FROM TERMINUS IN MITCHELLS PLAIN (TOWN CENTRE) VIA MORGENSTER TO THE TERMINUS AT SWARTKLIP INDUSTRIA AREA AND RETURN. E) MITCHELLS PLAIN - CROSSROADS ****************************** FROM TERMINUS IN MITCHELLS PLAIN (TOWN CENTRE) VIA EISLEBEN ROAD TO TERMINUS IN CROSSROADS AND RETURN. F) MITCHELLS PLAIN TERMINUS - MITCHELLS PLAIN RAILWAY STATION BETWEEN TERMINUS IN MITCHELLS PLAIN (TOWN CENTRE) AND THE RAILWAY STATION IN MITCHELLS PLAIN AND RETURN. G) MITCHELLS PLAIN INTERNAL ROUTE

LENTEGEUR STATION BUS TERMINUS, LAVENDER ROAD, MERRYDALE ROAD, SNAPDRAGON ROAD, EISLEBEN ROAD, EROS WAY, MITCHELL AVENUE, MORGENSTER ROAD, WESTGATE MALL, MORGENSTER ROAD, DAGBREEK STREET, PARK ROAD, THE CEDARS, WELTEVREDEN, SPINE ROAD, CARAVELLE ROAD, MERRYDALE ROAD, SPINE ROAD, KATDORING STREET 6TH AVENUE 7TH AVENUE, TOWN CENTRE TERMINUS AND RETURN. H) STRANDFONTEIN - BUCK ROAD TERMINUS FROM STRANDFONTEIN (SUBURB OF MITCHELLS PLAIN) VIA STRANDFONTEIN ROAD, FIFTH AVENUE TO BUCK ROAD TERMINUS AND RETURN. I) STRANDFONTEIN - HANOVER PARK TERMINUS FROM STRANDFONTEIN (SUBURB OF MITCHELLS PLAIN) VIA STRANDFONTEIN ROAD, WETTON CIRCLE, LANSDOWNE ROAD TO HANOVER PARK TERMINUS AND RETURN TO STRANDFONTEIN. J) STRANDFONTEIN - MUIZENBERG FROM STRANDFONTEIN (SUBURB OF MITCHELLS PLAIN) VIA BADEN POWELL DRIVE, ROYAL ROAD, BEACH ROAD TO ATLANTIC ROAD TERMINUS, MUIZENBERG AND RETURN VTA THE SAME ROUTE. K) MITCHELLS PLAIN - ATHLONE INDUSTRIA FROM MITCHELLS PLAIN (TOWN CENTRE) VIA WELTEVREDEN ROAD, LANSDOWNE ROAD, VANGUARD DRIVE, NEW TURFHALL ROAD, DAVID STREET, NOLL STREET, ANGELA STREET AND CLAUDE STREET TO ATHLONE INDUSTRIA AND RETURN VIA THE SAME ROUTE. THE FOLLOWING CONDITIONS ARE IMPOSED ON THIS OPERATING LICENCE IN RESPECT OF SCHEDULED BUS SERVICES. THE OPERATING LICENCE IS ISSUED FOR A PERIOD OF FIVE YEARS OR UNTIL THE CURRENT INTERIM CONTRACT IS REPLACED BY A NEGOTIATED CONTRACT (ENTERED INTO BETWEEN THE CITY OF CAPE TOWN AND THE GOLDEN ARROW BUS SERVICES) AS CONTEMPLATED IN SECTION 41 OF THE NATIONAL LAND TRANSPORT ACT (ACT 5 OF 2009), WHICHEVER OCCURS FIRST. WHERE THE INTERIM CONTRACT BETWEEN THE PROVINCIAL GOVERNMENT AND THE OPERATING LICENCE HOLDER (INCLUDING ALL ADDENDUMS TO THIS CONTRACT) IS TERMINATED, THE OPERATING LICENCE WILL BE CANCELLED SUMMARILY. WHERE THE INTERIM CONTRACT IS AMENDED SO AS TO CHANGE THE AUTHORITY CONVEYED BY THE OPERATING LICENCE, OR TO EXTEND THE DURATION OF THE CONTRACT, THE PROVINCIAL REGULATORY ENTITY MUST AMEND THE OPERATING LICENCE ACCORDINGLY. THE SERVICE TO WHICH THE OPERATING LICENCE RELATES MUST BE PROVIDED IN ACCORDANCE WITH THE VEHICLE OPERATOR AGREEMENT ENTERED INTO BETWEEN THE PROVINCIAL GOVERNMENT AND THE OPERATING LICENCE HOLDER. CHARTER SERVICE ***** 1.FROM POINTS WITHIN A RADIUS OF 20 KM FROM THE OPERATOR'S PLACE OF BUSINESS AT CHRISTOPHER STARK ROAD, ATLANTIS TO PLACES SITUATED WITHIN AN AREA WITH A RADIUS OF 240 KILOMETRES AND RETURN. 2.FROM POINTS WITHIN A RADIUS OF 67 KM FROM THE OPERATOR'S PLACE OF BUSINESS AT 103 BOFORS CIRCLE, EPPING INDUSTRIA TO PLACES SITUATED WITHIN AN AREA WITH A RADIUS OF 240 KILOMETRES AND RETURN. 3.FROM POINTS WITHIN THE MAGISTERIAL DISTRICTS OF BELLVILLE, CAPE TOWN, SIMONSTOWN, WYNBERG, GOODWOOD, KUILS RIVER AND BRACKENFELL TO PLACES

SITUATED WITHIN AN AREA WITH A RADIUS OF 240 KILOMETRES AND RETURN

4.FROM POINTS WITHIN A RADIUS OF 20KM FROM MAMRE TO PLACES SITUATED WITHIN AN AREA WITH A RADIUS OF 240 KILOMETRES AND RETURN. CONVEYANCE BY TENDER OR CONTRACT: CONVEYANCE UNDERTAKEN AS AND WHEN REQUIRED - THE CONVEYANCE BY CONTRACT OR AGREEMENT WITH ANY INDUSTRIAL OR COMMERCIAL CONCERN ON THE FOLLOWING ROUTES: (A) WITHIN THE MAGISTERIAL DISTRICT OF THE CAPE, BELLVILLE, WYNBERG, GOODWOOD, KUILS RIVER AND SIMONSTOWN OF THE EMPLOYEES IN THE EMPLOY OF SUCH CONCERN BETWEEN RESIDENTIAL AREA AND PLACE OF EMPLOYMENT WITHIN THE MAGISTERIAL DISTRICTS OF THE CAPE, BELLVILLE, WYNBERG, GOODWOOD, KUILS RIVER AND SIMONSTOWN ALONG ANY EXISTING BUS ROUTE OPERATED BY THE HOLDER OR ALONG ANY COMBINATION OF SUCH ROUTES WITH A DEVIATION FROM OR TO POINTS SITUATED ON EXISTING BUS ROUTES TO OR FROM POINTS SITUATED WITHIN A RADTUS OF 3 KM FROM SUCH ROUTES AND RETURN. TIMETABLE: AS AND WHEN REQUIRED. SCALE OF CHARGES: AS CONTRACTED (B) PERSONS ATTENDING SOCIAL FUNCTIONS OR OTHER PLACES OF AMUSEMENT OR SIGHTSEEING TOURS TO PLACES OF INTEREST OR ATTENDING PICNICS AND SPORTS. FROM ANY PLACE SITUATED NOT MORE THAN 2KM FROM ANY OTHER PLACE SITUATED NOT MORE THAN 2 KM FROM AN EXISTING AUTHORISED ROUTE OF THE HOLDER. (C) PERSONS ATTENDING HOSPITALS OR CLINICS FOR THE PURPOSE OF RECEIVING MEDICAL TREATMENT OR UNDERGOING MEDICAL EXAMINATIONS FROM ANY PLACE SITUATED NOT MORE THAN 2 KM FROM ANY EXISTING AUTHORISED ROUTE OR THE HOLDER TO HOSPITALS OR CLINICS SITUATED NOT MORE THAN 2KM FROM AN EXISTING AUTHORISED ROUTE OF THE HOLDER AND RETURN. GENERIC CONDITIONS IMPOSED ON THIS OPERATING LICENCE IN TERMS OF SECTION 57(5) OF THE NLTA 5/2009: A).THAT THE SERVICE AUTHORIZED BY THE OPERATING LICENCE IS PROVIDED WITH Α VEHICLE THAT IS AT ALL TIMES COMPLIANT WITH THE CONDITIONS OF THE NATIONAL ROAD TRAFFIC ACT (93 OF 1996) AND THE NATIONAL LAND TRANSPORT ACT (ACT 5 OF 2009). B).THAT THE SERVICE AUTHORIZED BY THE OPERATING LICENCES IS AT ALL TIMES PROVIDED IN A MANNER THAT IS SAFE FOR PASSENGERS AND THAT PASSENGERS ARE AT ALL TIMES TREATED WITH RESPECT AND DIGNITY. C).THAT THE OPERATING LICENCE ONLY BE USED IN RESPECT OF THE VEHICLE SPECIFIED THEREIN. D).THE OPERATOR MUST ENSURE THAT THE DRIVER OF THE VEHICLE SPECIFIED IN THE OPERATING LICENCE IS PROPERLY LICENCED AND HOLD THE REQUIRED PROFESSIONAL DRIVING PERMIT (PRDP). E).THAT THE OPERATOR AND HIS OR HER AUTHORISED EMPLOYEES ALWAYS MAINTAIN GOOD RELATIONS WITH THE GOVERNMENT DEPARTMENTS. F). THE OPERATOR OR HIS OR HER AUTHORISED EMPLOYEES MAY NOT THREATEN OR INTIMIDATE ANY PERSON OR FELLOW OPERATORS. G).WHERE THE OPERATOR OR HIS OR HER AUTHORISED EMPLOYEES IS INVOLVED IN

VIOLENT CONFRONTATIONS, THE OPERATING LICENCE WILL BE SUMMARILY CANCELLED USING THE PROVISIONS OF SECTION 79 OF THE NLTA. H). THE OPERATOR AND HIS OR HER AUTHORISED EMPLOYEES MAY NOT DISRUPT ANY GOVERNMENT MEETINGS. I). THE VEHICLE SPECIFIED IN THIS OPERATING LICENCE IS REGISTERED IN THE NAME OF THE OPERATING LICENCE HOLDER J).A DUPLICATE ORIGINAL OPERATING LICENCE MARKED "FOR THE FILE" HAS BEEN ISSUED FOR THE SAME VEHICLE. THE SERIAL NUMBER OF THIS FACE VALUE DOCUMENT IS 3440602. THIS DUPLICATE DOCUMENT MUST BE KEPT IN A SAFE PLACE BY THE OPERATOR (NOT IN THE VEHICLE) AND CANNOT BE USED TO PROVIDE ANY FORM OF PUBLIC TRANSPORT SERVICE. K.WHERE THE ORIGINAL OPERATING LICENCE "MARKED FOR THE VEHICLE" IS LOST OR DAMAGED, THE HOLDER MUST IMMEDIATELY APPLY FOR A DUPLICATE OPERATING LICENCE. THE DUPLICATE ORIGINAL OPERATING LICENCE MARKED "FOR THE FILE" MAY HOWEVER BE USED BY THE OPERATOR DURING COURT CASES TO SHOW THAT THE VEHICLE IS LINKED TO A VALID OPERATING LICENCE. L).WHERE THE DUPLICATE ORIGINAL OPERATING LICENCE MARKED "FOR THE FILE" IS USED TO PROVIDE A PUBLIC TRANSPORT SERVICE WITH A VEHICLE NOT SPECIFIED THEREIN (DIFFERENT REGISTRATION, CHASSIS OR ENGINE NUMBER), THE OPERATING LICENCE WILL BE SUMMARILY WITHDRAWN USING THE PROVISIONS OF SECTION 79 OF THE NATIONAL LAND TRANSPORT ACT (ACT NO.5 OF 2009). IN SUCH CASES, THE OPERATOR WILL HAVE TO SURRENDER BOTH ORIGINAL OPERATING LICENCES AS WELL AS DISTINGUISHING MARKS RELATING TO THE SERVICE. OP.8246981. (2) G.A.B.S. (PTY) LTD ID NO 920123407. (3) DISTRICT: GANYESA. POSTAL ADDRESS: P.O. BOX 1795, CAPE TOWN, 8000. (4) NEW APPLICATION. (5) 1 X 91 PASSENGERS. (6) THE CONVEYANCE OF PERSONS ON A PARTICULAR BUS ROUTE. (7) AUTHORITY: BUS ROUTES: ******* PASSENGERS AND THEIR PERSONAL EFFECTS, LUGGAGE AND PARCELS WITHIN THE MAGISTERIAL DISTRICTS OF THE CAPE, WYNBERG, BELLVILLE, SIMONSTOWN, GOODWOOD AND KUILSRIVER AND PASSENGERS AND THEIR PERSONAL EFFECTS, LUGGAGE AND PARCELS OVER THE FOLLOWING ROUTES CITY - BLOUBERG - MELKBOSSTRAND - FROM RIEBEECK STREET, ADDERLEY STREET, HEERENGRACHT, HERTZOG BOULEVARD, PIROW STREET, NATIONAL ROAD, MARINE DRIVE, PAARDEN ISLAND ROAD, CARLISLE STREET, NEPTUNE STREET, SERVICE ROAD, SECTION STREET, KOEBERG ROAD TO KILLARNEY, THEN BLOUBERG MAIN ROAD, OTTO DU PLESSIS DRIVE, SIR DAVID BAIRD DRIVE, BLOUBERG, THEN ALONG SIR BAIRD DRIVE, OTTO DII PLESSIS DRIVE, 11TH AVENUE (MELKBOSSTRAND), MOSTERT STREET, TO TERMINUS ΙN 6TH AVENUE: RETURNING VIA 6TH AVENUE, OTTO DU PLESSIS DRIVE, THEN SAME ROUTE AS FAR AS HEERENGRACHT, HANS STRIJDOM AVENUE, LONG STREET TO RIEBEECK STREET. SCOTTSDENE (KRAAIFONTEIN) - HOCROFT FARM - DURBANVILLE

FROM SCOTTSDENE (KRAAIFONTEIN) ALONG THE OLD PAARL ROAD LEFT INTO AND ALONG THE FISANTEKRAAL - AGTER PAARL ROAD THEN LEFT INTO AND ALONG THE MALMESBURY - DURBANVILLE ROAD TO A TERMINAL POINT IN DURBANVILLE. RETURN VIA THE SAME ROUTE . BELLVILLE STATION - KRAAIFONTEIN - SCOTTSDENE AND DE NOVO FROM BLANCKENBERG STREET AND/OR CHARL MALAN STREET ALONG RAILWAY STREET, WILSHAMER STREET, CHARL MALAN STREET, DURBAN STREET, VOORTREKKER ROAD, OLD PAARL ROAD, AS FAR AS DE NOVO - RETURNING VIA OLD PAARL ROAD, VOORTREKKER ROAD, DURBAN STREET, RAILWAY STREET, BLANCKENBERG STREET AND WILSHAMMER STREET TO CHARL MALAN STREET. BELLVILLE STATION - BLACKHEATH - LAYMORE FARM FROM BELLVILLE STATION, VIA SOUTH STREET, BLANCKENBERG STREET, WILSHAMMER STREET, CHARL MALAN STREET, VOORTREKKER ROAD, STRAND ROAD, STATION ROAD ΤO KUILS RIVER STATION, RETURNING TO STRAND ROAD AND CONTINUING AS FAR AS: A. JUNCTION OF WIMBLEDON ROAD, THEN ALONG WIMBLEDON ROAD TO B.M.C. MOTOR COMPANY WORKS, RETURNING VIA SAME ROUTE TO BELLVILLE STATION. B. LAYMORE FARM, RETURNING VIA SAME ROUTE TO BELLVILLE STATION. EERSTE RIVER - KLEINVLEI FROM EERSTE RIVER STATION VIA THE STRAND ROAD THEN ALONG KLEINVLEI STREET AND KEEROM STREET TO A POINT AT THE END OF THE EXISTING KEEROM STREET NEAR ITS INTERSECTION WITH PROTEA AVENUE. RETURN VIA THE SAME ROUTE TO EERSTE RIVER STATION. MOWBRAY - CALTEX REFINERY - POTSDAM ******************************* FROM MOWBRAY VIA DURBAN ROAD, KLIPFONTEIN ROAD, ATHLONE, KLIPFONTEIN ROAD, VANGUARD DRIVE, GUNNERS CIRCLE, VANGUARD DRIVE AND BOUNDARY ROAD AND MALMESBURY NATIONAL ROAD (N7), TO CALTEX (AFRICA) LIMITED REFINERY AND POTSDAM. KILLARNEY - NUCLEAR POWER STATION AT DUINEFONTEIN FROM THE CAMBRIDGE HOTEL, MILNERTON VIA KOEBERG ROAD TO KILLARNEY THEN VIA BLOUBERG MAIN ROAD, OTTO DU PLESSIS DRIVE, SIR DAVID BAIRD DRIVE, BLOUBERG THEN ALONG SIR DAVID BAIRD DRIVE, OTTO DU PLESSIS DRIVE, 11TH AVENUE (MELKBOSSTRAND) MOSTERT STREET AS FAR AS MELKBOSSTRAND TERMINUS IN 6TH AVENUE THEN ALONG THE DUINEFONTEIN ROAD AS FAR AS THE NUCLEAR POWER STATION AT DUINEFONTEIN. RETURN VIA THE SAME ROUTE. HANOVER PARK - FIRGROVE (DIRECT) ************************** FROM FIRGROVE STATION ROAD, INTO VOORTREKKER ROAD PASS FAURE STATION, LEFT INTO THE STELLENBOSCH NATIONAL ROAD, RIGHT INTO OLD STRAND ROAD, LEFT INTO THE KUILS RIVER NATIONAL ROAD, RIGHT INTO THE SWARTKLIP ROAD, OVER THE RAILWAY CROSSING TO CROSSROADS AT PHILIPPI. ALONG LANSDOWNE ROAD INTO HANOVER PARK AVENUE, SURRAN ROAD, STONELANDS ROAD, LONSTON ROAD, TO A

TERMINAL POINT IN LANSPORT ROAD, HANOVER PARK TERMINUS. RETURN VIA THE SAME ROUTE. FIRGROVE - HANOVER PARK (VIA COAST ROAD) ********************************** FROM FIRGROVE STATION VIA OLD STRAND ROAD LEFT INTO AND ALONG STELLENBOSCH ROAD OVER NATIONAL ROAD (N2) BRIDGE INTO THE COASTAL ROAD (BADEN POWELL DRIVE) RIGHT INTO AND ALONG SWARTKLIP ROAD LEFT INTO LANSDOWNE ROAD RIGHT INTO HEIN ROAD LEFT INTO LANSDOWNE ROAD AS FAR AS HANOVER PARK TERMINUS. RETURN VIA THE SAME ROUTE. DASSENBERG - KILLARNEY FROM DASSENBERG - SIDING AND CHATSWORTH ALONG THE LOCAL ROAD TO ITS INTERSECTION WITH CAPE TOWN/MALMESBURY NATIONAL ROAD (N7) ALONG THE NATIONAL ROAD TO ITS INTERSECTION WITHIN THE ROAD LEADING TO POTSDAM. THROUGH POTSDAM TO AN INTERCHANGE POINT AT KILLARNEY. RETURN VIA SAME ROUTE. KILLARNEY - HANOVER PARK FROM KILLARNEY VIA KOEBERG ROAD, PLATTERKLOOF ROAD, MALMESBURY NATIONAL ROAD (N7), VANGUARD DRIVE, HEIN ROAD AND LANSDOWNE ROAD TO HANOVER PARK TERMINUS. RETURN VIA SAME ROUTE. DASSENBERG SIDING - CAPE TOWN VIA NATIONAL ROAD FROM DASSENBERG SIDING VIA CHATSWORTH AND GROENRIVIER ONTO AND ALONG THE NATIONAL ROAD (N7), KOEBERG ROAD, VOORTREKKER ROAD, ALBERT ROAD, RUSSEL STREET, SIR LOWRY ROAD, PIROW STREET OVER PIROW BRIDGE TO TERMINAL POINT ON THE CAPE TOWN GOLDEN ACRE. RETURN VIA THE SAME ROUTE, SUBJECT TO THE CONDITION THAT ON THE FORWARD JOURNEY TO CAPE TOWN NO PASSENGERS BE PICKED UP ALONG THE NATIONAL ROAD (N7) AND ON THE RETURN JOURNEY FROM CAPE TOWN NO PASSENGERS BE SET DOWN ALONG THE NATIONAL ROAD (N7). MALMESBURY ROUTE DESCRIPTION: ********** A) MALMESBURY VIA ABBOTSDALE/KILLARNEY - CAPE TOWN DEPART MALMESBURY TERMINUS IN ZAMIA STREET, LEFT JAKARANDA, LEFT UNKNOWN STREET, LEFT IRIS, RIGHT GARDENIA, RIGHT HANEKOM, LEFT LEEUBEKKIE, LEFT HIVICUS, RIGHT GARDENIA, LEFT FRAISIA, LEFT ACRELAAN, RIGHT JAKARANDA, RIGHT ACACIA, LEFT DISIA, RIGHT ABBOTSDALE ROAD, LEFT N7, RIGHT POTSDAM, KOEBERG ROAD, (VIA KILLARNEY) KOEBERG ROAD, RIGHT VOORTREKKER ROAD, RIGHT AROUND SALT RIVER TRAFFIC CIRCLE INTO ALBERT ROAD, NEWMARKET ROAD, STRAND STREET EXT., LEFT BUITEKANT STREET TO CAPE TOWN, GOLDEN ACRE. B) CAPE TOWN - MALOMESBURY VIA KILLARNEY/ABBOTSDALE DEPART FROM CAPE GOLDEN ACRE, TO BUITEKANT STREET RIGHT STRAND STREET EXT, NEWMARKET ROAD, ALBERT ROAD, INTO SALT RIVER TRAFFIC CIRCLE ARUND LEFT VOORTREKKER ROAD, LEFT KOEBERG ROAD (VIA KILLARNEY) KOEBERG ROAD, POTSDAM, LEFT N7 RIGHT ABBOTDALE ROAD, LEFT DISIA, RIGHT ACACIA, LEFT JAKARANDA, LEFT ACRELAAN RIGHT FRAISIA RIGHT GARDENIA LEFT HIVICUS, RIGHT LEEUBEKKIE RIGHT HANEKOM LEFT GARDENIA, LEFT IRIS, RIGHT UNKNOWN STREET, RIGHT JAKARANDA, RIGHT ZAMIA STREET, TO MALMESBURY TERM. C) CAPE TOWN - WESBANK (MALMESBURY) VIA KILLARNEY/ABBOTSDALE

DEPART FROM CAPE TOWN TO BUITEKANT STREET RIGHT, RIGHT STRAND STREET EXT., NEWMARKET ROAD, ALBERT ROAD, INTO SALT RIVER TRAFFIC CIRCLE AROUND LEFT VOORTREKKER ROAD, LEFT KOEBERG (VIA KILLARNEY) KOEBERG ROAD, POTSDAM, TTTT N7 RIGHT ABBOTSDALE ROAD, LEFT DISIA, RIGHT ACACIA, LEFT JAKARANDA, LEFT ACRELAAN, RIGHT FRAISIA, RIGHT GARDENIA, LEFT HIVICUS, RIGHT LEEUBEKKIE, RIGHT HANEKOM, LEFT GARDENIA, LEFT IRIS, RIGHT UNKNOWN STREET, RIGHT JAKARANDA, RIGHT ZAMIA STREET, IN VIA MALMESBURY TERM VIA IRIS ROAD, ALPHA. RIGHT MYRTLE ROAD, RIGHT THEN WESTBANK PARKING AREA. D) WESBANK (MALMESBURY) - CAPE TOWN VIA ABBOTSDALE/KILLARNEY DEPART FROM WESBANK PARKING AREA, THEN LEFT MYRTLE ROAD, RIGHT ALPHA, IRIS ROAD VIA MALMESBURY TERMINUS IN ZAMIA STREET, LEFT JAKARANDA, LEFT UNKNOWN STREET, LEFT IRIS, RIGHT GARDENIA, RIGHT HANEKOM, LEFT LEEUBEKKIE, LEFT HIVICUS, RIGHT GARDENIA, LEFT FRAISIA, LEFT ACRELAAN, RIGHT JAKARANDA, RIGHT ACACIA, LEFT DISIA, RIGHT ABBOTSDALE ROAD, LEFT N7, RIGHT POTSDAM, KOEBERG ROAD, (VIA KILLLARNEY) KOEBERG ROAD, RIGHT VOORTREKKER ROAD, RIGHT AROUND SALT RIVER TRAFFIC CIRCLE INTO ALBERT ROAD, NEWMARKET ROAD, STRAND STREET EXT., LEFT BUITEKANT STREET TO CAPE TOWN GOLDEN ACRE. E) MALMESBURY - A.D.E. VIA ABBOTSDALE/KALBASKRAAL/ATLANTIS IND DEPART MALMESBURY TERMINUS IN ZAMIA STREET, LEFT JAKARANDA, LEFT UNKNOWN STREET, LEFT IRIS, RIGHT GARDENIA, RIGHT HANEKOM, LEFT LEEUBEKKIE, LEFT HIVICUS, RIGHT GARDENIA, LEFT FRAISIA, LEFT ACRELAAN, RIGHT JAKARANDA, RIGHT ACACIA, LEFT DISIA, RIGHT ABBOTSDALE ROAD, LEFT N7, LEFT INTO KALBASKRAAL ROAD, THEN RETURN VIA KALBASKRAAL ROAD TOWARDS N7, THEN TURN LEFT ONTO N7, RIGHT KLEIN DASSENBERG DRIVE, RIGHT MELKBOS (ATLANTIS IND), LEFT CHRISTOPHER STARKE, THEN ACROSS CHAREL UYS INTO CHRISTOPHER STARKE, LEFT JOHN VAN NIEKERK, THEN OVER CHAREL UYS INTO JOHAN VAN NIEKERK, THEN RIGHT NEIL HARE, RIGHT CHARLES PIERS, RIGHT VIA WILLIAM GOURLAY TO A.D.E. F) A.D.E. MALMESBURY VIA ATLANTIS IND/KALBASKRAAL/ABBOTSDALE DEPART FROM A.D.E. TO GOURLAY WILLIAM VIA LEFT CHARLES PIERS, LEFT NEIL HARE, THEN LEFT JOHN VAN NIEKERK, INTO CHAREL UYS, THEN OVER JOHAN VAN NIEKERK, CHRISTOPHER STARKE, INTO CHAREL UYS, THEN CHRISTOPHER STARKE, RIGHT (ATLANTIS IND) MELKBOS LEFT KLEIN DASSENBERG DRIVE, LEFT N7 ONTO TURN RIGHT N7 RIGHT TOWARDS KALBASKRAAL ROAD, VIA THEN RETURN RIGHT ABBOTSDALE ROAD, LEFT DISIA, RIGHT ACACIA, LEFT JAKARANDA, LEFT ACRELAAN, RIGHT FRAISIA, RIGHT GARDENIA, LEFT HIVICUS, RIGHT LEEUBEKKIE RIGHT HANEKOM, LEFT GARDENIA, LEFT IRIS, RIGHT UNKNOWN STREET, JAKARANDA, RIGHT ZAMIA STREET, TO MALMESBURY TERM. G) MALMESBURY VIA ABBOTSDALE/KALBASKRAAL/KILLARNEY - CAPE TOWN DEPART MALMESBURY TERMINUS IN ZAMIA STREET, LEFT JAKARANDA, LEFT UNKNOWN STREET, LEFT IRIS, RIGHT GARDENIA, RIGHT HANEKOM, GARDENIA, RIGHT HANEKOM, LEFT LEEUBEKKIE, LEFT HIVICUS, RIGHT GARDENIA, LEFT FRAISIA, LEFT ACRELAAN, RIGHT JAKARANDA, RIGHT ACACIA, LEFT DISIA, RIGHT ABBOTSDALE ROAD, LEFT Ν7, RIGHT POTSDAM, KOEBERG ROAD, (VIA KILLARNEY) KOEBERG ROAD, RIGHT

VOORTREKKER ROAD, RIGHT AROUND SALT RIVER TRAFFIC CIRCLE INTO ALBERT ROAD, NEWMARKET ROAD, STRAND STREET EXT., LEFT BUITEKANT STREET TO CAPE TOWN GOLDEN ACRE. H) CAPE TOWN - MALMESBURY VIA KILLARNEY / KALBASKRAAL / ABBOTSDALE DEPART FROM CAPE TOWN GOLDEN ACRE TO BUITEKANT STREET, RIGHT STRAND STREET, EXT NEWMARKET ROAD, ALBERT ROAD, INTO SALT RIVER TRAFFIC CIRCLE AROUND LEFT VOORTREKKER ROAD, LEFT KOEBERG ROAD, (VIA KILLARNEY) KOEBERG ROAD, POTSDAM LEFT N7 RIGHT ABBOTSDALE ROAD, LEFT DISIA LEFT JARKANDA, RIGHT ACRELAAN, RIGHT FRAISIA, RIGHT GARDENIA LEFT HIVICUS, RIGHT LEEUBEKKIE, RIGHT HANEKOM, LEFT GARDENIA, LEFT IRIS RIGHT UNKNOWN STREET, RIGHT JAKARANDA, RIGHT ZAMIA STREET, TO MALMESBURY TERM. I) MALMESBURY - PHILIDELHIA ***** DEPART MALMESBURY TERMINUS VIA MALMESBURY MAIN ROAD, LEFT OLD MAMRE/DARLING ROAD, LEFT PHILAPDELPHIA ROAD TO PHILADELPHIA TERMINUS. J) PHILADELPHIA - MALMESBURY DEPART FROM RIGHT PHILAPDELPHIA ROAD TO PHILADELPHIA TERMINUS, RIGHT OLD MAMRE/DARLING ROAD, MALMESBURY TERMINUS VIA MALMESBURY MAIN ROAD. K) MALMESBURY - DASSENBERG VIA ABBOTSDALE/KALBASKRAAL DEPART MALMESBURY TERMINUS IN ZAMIA STREET, LEFT JAKARANDA, LEFT UNKNOWN STREET, LEFT IRIS, RIGHT GARDENIA, RIGHT HANEKOM, LEFT LEEUBEKKIE, LEFT HIVICUS, RIGHT GARDENIA, LEFT FRAISIA, LEFT ACRELAAN, RIGHT JAKARANDA, RIGHT ACACIA, LEFT DISIA, RIGHT ABBOTSDALE ROAD, RIGHT N7 LEFT DASSENBERG MAIN ROAD TO DASSENBERG TERMINUS L) DASSENBERG - MALMESBURY DEPART FROM DASSENBERG TERM TO DASSEBERG MAIN ROAD, RIGHT DARLING ROAD/OLD MAMRE INTO MALMESBURY ROAD, VIA MALMESBURY. M) MALMESBURY - DASSENBERG ***** DEPART MALMESBURY TERMINUS VIA MALMESBURY ROAD LEFT INTO OLD MAMRE/DARLING ROAD, LEFT DASSENBERG MAIN ROAD TO DASSENBERG TERMINUS. N) CHATSWORTH VIA DASSENBERG - MALMESBURY DEPART CHATSWORTH TERMINUS IN QUEENS ROAD, LEFT HUDSONSEN ROAD, RIGHT 1ST AVENUE, LEFT MALMESBURY ROAD, RIGHT LINKS, RIGHT MOUNTVIEW ROAD, RIGHT 2ND AVENUE, LEFT ABBOT STREET, RIGHT 5TH AVENUE INTO CHATSWORTH MAIN ROAD, LEFT DASSENBERG MAIN ROAD, LEFT N7, VIA MALMESBURY ROAD TO MALMESBURY TERMINUS. O) MALMESBURY - CHATSWORTH VIA DASSENBERG DEPART FROM MALMESBURY TERMINUS TO MALMESBURY ROAD VIA N7 RIGHT DASSENBERG MAIN ROAD, RIGHT CHARTWORTH MAIN ROAD, INTO 5TH AVENUE, LEFT ABBOT STREET, RIGHT 2ND AVENUE LEFT MOUNTVIEW ROAD LEFT LINKS, LEFT MALMESBURY ROAD,

RETURN VIA THE SAME ROUTE.

RIGHT 1ST AVENUE, LEFT HUDSONSEN ROAD, RIGHT QUEENS ROAD, IN CHATWORTH TERM. P) DARLING - MALMESBURY ****** DEPART DARLING TERMINUS IN 17TH AVENUE, LEFT DURBAN ROAD, LEFT CALEDON, RIGHT CHURCH STREET, LEFT INTO OLD MAMRE/DARLING STREET, LEFT MALMESBURY ROAD TO TERMINUS. Q) MALMESBURY - DARLING ***** DEPART FROM TERMINUS TO MALMESBURY RIGHT DARLING/OLD MAMRE INTO RIGHT CHURCH STREET LEFT CALEDON, RIGHT DURBAN ROAD, RIGHT 17TH AVENUE DARLING TERMINUS. MALMESBURY - CAPE TOWN NOT MORE THAN 15 RESIDENTS OF MALMESBURY AND KALBASKRAAL AND RESIDENTS OF MALMESBURY, ABBOTSDALE, KALBASKRAAL AND VAN SCHOORSDRIF - EMPLOYED OR AT SCHOOL IN CAPE TOWN AND VICINITY - BETWEEN WESBANK, MALMESBURY AND THE STATION DECK, CAPE TOWN VIA - THE SAME ROUTE. ABBOTSDALE - CAPE TOWN ***** FROM MALMESBURY ALONG NATIONAL ROAD, AS FAR AS ROAD LEADING TO ABBOTSDALE, THEN THROUGH ABBOTSDALE AND KALBASKRAAL BACK INTO AND ALONG THE NATIONAL ROAD, TYGERVALLEY ROAD, KOEBERG ROAD, THROUGH MILNERTON AND BROOKLYN INTO MAITLAND THEN VIA VOORTREKKER ROAD, ALBERT ROAD, RUSSEL STREET, SIR LOWRY ROAD AND PIROW STREET, TO TERMINAL POINT ON THE CAPE TOWN STATION DECK. RETURNING VIA THE SAME ROUTE AS FAR AS THE TERMINAL POINT IN ABBOTSDALE, THEN BACK ONTO AND ALONG THE OLD CAPE TOWN/MALMESBURY ROAD INTO MALMESBURY. PHILADELPHIA - CAPE TOWN ***** FROM MALMESBURY ALONG THE OLD MALMESBURY/CAPE TOWN ROAD AS FAR AS THE ROAD LEADING INTO ABBOTSDALE - RETURNING TO MALMESBURY VIA THE SAME ROUTE AND THEN VIA NATIONAL ROAD, THROUGH PHILADELPHIA TO VAN SCHOORSDRIFT, THEN VTA STEELWATER AND KALKFONTEIN, BACK ONTO AND ALONG THE NATIONAL ROAD AND KOEBERG ROAD, THROUGH MILNERTON INTO MAITLAND, THEN VIA VOORTREKKER ROAD, ALBERT ROAD, RUSSEL STREET, SIR LOWRY ROAD AND PIROW STREET TO TERMINAL POINT ON THE CAPE TOWN STATION DECK. RETURNING VIA THE SAME ROUTE AS FAR AS THE TERMINAL POINT IN ABBOTSDALE THEN BACK ONTO AND ALONG THE NATIONAL ROAD INTO MALMESBURY. KALBASKRAAL - CAPE TOWN ****************** FROM MALMESBURY ALONG OLD MALMESBURY/CAPE TOWN ROAD INTO ABBOTSDALE THEN RETURNING TO AND ALONG SAME ROAD THROUGH KALBASKRAAL ONTO AND ALONG THE NATIONAL ROAD, TIGERVALLEY ROAD AND KOEBERG ROAD, THROUGH MILNERTON INTO MAITLAND THEN VIA VOORTREKKER ROAD, ALBERT ROAD, RUSSEL STREET, SIR LOWRY ROAD, PIROW STREET TO TERMINAL POINT ON THE CAPE TOWN STATION DECK. RETURNING VIA THE SAME ROUTE. MALMESBURY - CAPE TOWN (NATIONAL ROAD) FROM MALMESBURY ALONG NATIONAL ROAD AND KOEBERG ROAD, THROUGH MILNERTON INTO MAITLAND THEN VIA VOORTREKKER ROAD, ALBERT ROAD, RUSSEL STREET, SIR LOWRY ROAD, PIROW STREET TO TERMINAL POINT ON THE CAPE TOWN STATION DECK.

MAMRE - CAPE TOWN (VIA PELLA) -******** FROM MAMRE VIA MAMRE LOCAL ROAD, DARLING ROAD AND MISSION ROAD TO PELLA, BACK ONTO AND ALONG THE DARLING ROAD AND CAPE TOWN/MALMESBURY NATIONAL ROAD, ALONG NATIONAL ROAD AND KOEBERG ROAD THROUGH POTSDAM, KILLARNEY, MILNERTON AND BROOKLYN ONTO VOORTREKKER ROAD, NEWMARKET STREET, RUSSEL STREET, SIR LOWRY ROAD, PIROW STREET, OVER PIROW BRIDGE TO TERMINAL POINT ON CAPE TOWN STATION DECK. RETURN VIA THE SAME ROUTE. MAMRE - CAPE TOWN VIA PELLA, PAARL/CAPE TOWN AND MALMESBURY/CAPE TOWN NATIONAL ROAD: ** FROM MAMRE VIA LOCAL ROAD, DARLING ROAD AND MISSION ROAD INTO PELLA, THEN VIA DARLING ROAD, MALMESBURY/CAPE TOWN NATIONAL ROAD, PAARL/CAPE TOWN NATIONAL ROAD, KOEBERG ROAD, VOORTREKKER ROAD, ALBERT ROAD, NEWMARKET STREET, RUSSEL STREET, SIR LOWRY ROAD, PIROW STREET OVER PIROW BRIDGE TO CAPE TOWN STATION DECK. RETURN VIA THE SAME ROUTE. MAMRE - CAPE TOWN (VIA MELKBOSSTRAND) FROM MAMRE VIA MAMRE LOCAL ROAD AND DARLING ROAD TO ITS INTERSECTION WITH CAPE TOWN/DARLING ROAD, ALONG MELKBOSSTRAND/DARLING ROAD TO MELKBOSSTRAND, THEN ALONG THE COAST ROAD TO BLOUBERGSTRAND, THEN VIA KILLARNEY, MILNERTON AND BROOKLYN ONTO VOORTREKKER ROAD AT MAITLAND, CONTINUING ALONG VOORTREKKER ROAD, ALBERT ROAD, NEWMARKET STREET, RUSSEL STREET, SIR LOWRY ROAD, PIROW STREET OVER PIROW BRIDGE TO TERMINAL POINT ON THE CAPE TOWN STATION DECK. RETURN VIA THE SAME ROUTE. MAMRE - CAPE TOWN (VIA DASSENBERG, CHATSWORTH AND ADDERLEY ROAD) FROM MAMRE VIA SAXONWORLD, CHATSWORTH AND DASSENBERG ONTO NATIONAL ROAD, THEN VIA PHILADELPHIA, ADDERLEY ROAD, DURBANVILLE, BELLVILLE, VOORTREKKER ROAD, ALBERT ROAD, NEWMARKET STREET, RUSSEL STREET, SIR LOWRY ROAD, PIROW STREET OVER PIROW BRIDGE TO TERMINAL POINT ON THE CAPE TOWN STATION DECK. RETURN VIA THE SAME ROUTE. DARLING - MAMRE - CAPE TOWN (VIA PAARDEN EILAND) FROM TERMINAL POINT AT THE ENTRANCE TO THE TOWNSHIP AT DARLING, THROUGH MAMRE ALONG DARLING ROAD TO ITS JUNCTION WITH THE MALMESBURY/CAPE TOWN NATIONAL ROAD, THEN VIA POTSDAM, KILLARNEY, MILNERTON, KOEBERG ROAD, WYATT STREET (PAARDEN EILAND) SECTION STREET, MARINE DRIVE, TABLE BAY BOULEVARD (WOODSTOCK), LOWER CHURCH STREET, NEW MARKET STREET, RUSSEL STREET, SIR LOWRY ROAD, PIROW STREET, PIROW BRIDGE TO TERMINAL POINT ON CAPE TOWN STATION DECK. RETURN VIA THE SAME ROUTE. NYANGA/GUGULETU TO CALTEX REFINERY/POTSDAM FROM NYANGA TERMINUS VIA GUGULETU AND ROADS NY6 AND NY1 TO KLIPFONTEIN ROAD THEN VIA: (A) VANGUARD DRIVE (AND LANGA) AND GUNNERS CIRCLE; AND/OR (B) NYANGA WEST ROAD, BOUNDARY ROAD, VANGUARD DRIVE, MALMESBURY NATIONAL ROAD TO CALTEX (AFRICA) LIMITED REFINERY AND POTSDAM AND RETURN VIA THE SAME ROUTE. MFULENI TO KUILS RIVER STATION VIA BLACKHEATH STATION: ROUTE A:- FROM MFULENI TOWNSHIP VIA UNNAMED ACCESS ROAD. FROM TOWNSHIP, UNNAMED ROAD, UNNAMED ROAD, UNNAMED ROAD, UNNAMED ROAD, UNNAMED ROAD, UNNAMED ROAD, MAIN ROAD, CAMPAGNE STREET, FABRIEK STREET, UNNAMED ROAD,

SAMMY ROAD, STATION ROAD. RETURN VIA THE SAME ROUTE. ROUTE B - MFULENI TO KUILS RIVER STATION VIA NOOIENSFONTEIN ROAD - FROM MFULENI TOWNSHIPS VIA UNNAMED ROAD. FROM TOWNSHIPS, UNNAMED ROAD, NOOIENSFONTEIN ROAD, RAILWAY BRIDGE, DE KUILERN STREET, MURRAY STREET, UNNAMED ROAD, SAMMY ROAD, STATION ROAD. RETURN VIA THE SAME ROUTE. ROUTE C: - MFULENI - NYANGA AND GUGULETU - FROM MFULENI VIA UNNAMED ROAD, THEN ALONG OLD STRAND - CAPE TOWN ROAD TO ITS JUNCTION WITH NATIONAL ROAD N2 AT SWARTKLIP JUNCTION. THEN VIA NATIONAL ROAD N2 AS FAR AS BORCHARDS QUARRY ROAD. THEN ALONG BORCHARDS QUARRY ROAD, NY108, OWEN DRIVE, MILLERS STREET, ZWELITSHA DRIVE, SITHANDATU AVENUE, TERMINUS STREET, NY78, NY1, NY109 TO TERMINUS AT HEIDEVELD STATION. RETURN JOURNEY VIA THE SAME ROUTE. ROUTE D - MFULENI - FAURE - FROM MFULENI VIA UNNAMED ROAD THEN ALONG OLD CAPE TOWN - STRAND ROAD AS FAR AS FAURE. RETURN VIA THE SAME ROUTE. KHAYELITSHA - SOMERSET WEST ****** FROM KHAYELITSHA BUS TERMINUS VIA KHAYELITSHA, LINK ROAD TO SITE C (SITE SERVICE CAMP), THROUGH SITE C TO SWARTKLIP ROAD, RIGHT ONTO KUILS RIVER FREEWAY, ONTO N2 TOWARDS SOMERSET WEST, LEFT R44, RIGHT MAIN ROAD, RIGHT CHURCH STREET TO SOMERSET WEST BUS TERMINUS. RETURN OVER THE REVERSE OF THE ABOUT ROUTE. ATLANTIS ****** A) ATLANTIS - SAXONSEA (INTERNAL) FROM C/O STARKE AND C. UYS VIA C UYS, KERRIA STREET, GARDENIA STREET, OVER CHAREL UYS STREET INTO GARDENIA STREET, GROSVENORE, PALMER, MEERMIN, REYGERSDAL, CHAREL UYS, SAMPSON RIGHT AROUND WESFLEUR, ANNA LANE VIA GROSVENOR TO SAXONSEA TERMINUS AND RETURN. B) ATLANTIS - CNR HEIN AND KLIPFONTEIN ROAD, CAPE TOWN METROPOLITAN AREA ** DEPART SAXONSEA TERMINUS, GROSVENOR, ANNA LANE, BRUTUS, CHAREL UYS, REYGERSDAL, MEERMIN, PALMER AVENUE, GROSVENOR INTO GARDENIA, KERRIA, CHAREL UYS, DASSENBERG DRIVE, WESTCOAST ROAD, BLAAUWBERG (VIA TABLE VIEW SHOPPING CENTRE), KOEBERG ROAD, (VIA KILLARNEY TERMINUS), MONTAGUE DRIVE, BOSMANDAM ROAD, N7, VANGUARD DRIVE, KLIPFONTEIN ROAD, HEINS ROAD, LANSDOWNE ROAD, OTTERY ROAD, LONEDOWN ROAD, STONELANDS ROADS, SURREN ROAD, HANOVER PARK TERMINUS AND RETURN. C) ATLANTIS (WESFLEUR) - MAMRE AND RETURN FROM A.D.E. VIA WILLIAM GOURLAY, CHARLES PIERS, NIEL HARE ROAD, JOHN VAN NIEKERK STREET, CHAREL UYS DRIVE, CHRISTOPHER STARKE, CHAREL UYS DRIVE, OLD MAMRE/DARLING ROAD, MAMRE MAIN ROAD, AROUND TRAFFIC CIRCLE, ENON ROAD, PARADISE ROAD, SILVERSTREAM ROAD, TO CNR. OLD MAMRE/DARLING ROAD AND RETURN. D) ATLANTIS (WESFLEUR) - MALMESBURY AND RETURN FROM A.D.E. VIA WILLIAM GOURLAY, CHARLES PIERS, NIEL HARE ROAD, JOHN VAN NIEKERK STREET, CHAREL UYS, JOHAN VAN NIEKERK STREET, CHRISTOPHER STARKE,

CHAREL UYS, MELKBOS STREET (ATLANTIS INDUSTRIA), KLEIN DASSENBERG DRIVE, Ν7 TOWARDS KALBASKRAAL ROAD, ONTO KALBASKRAAL ROAD, N7, ABBOTSDALE ROAD, DISIA STREET, ACACIA STREET, JAKARANDA STREET, ACRELAAN, FRAISIA STREET, GARDENIA STREET, HIVICUS STREET, LEEUBEKKIE STREET, HANEKOM STREET, GARDENIA STREET, IRIS STREET, JAKARANDA STREET, ZAMIA STRAAT, MALMESBURY TERMINUS AND RETURN. TO AND FROM MITCHELLS PLAIN A) MITCHELLS PLAIN - NYANGA STATION FROM THE TERMINUS IN MITCHELLS PLAIN (TOWN CENTRE), EISLEBEN ROAD OR WELTEVREDEN ROAD, LANSDOWNE ROAD, DUINEFONTEIN ROAD, NYANGA STATION AND RETURN. B) MITCHELLS PLAIN - MANNENBERG TERMINUS MITCHELLS PLAIN TERMINUS (TOWN CENTRE), EISLEBEN ROAD OR WELTEVREDEN ROAD, LANSDOWNE ROAD, VYGEKRAAL STREET, MANENBERG TERMINUS AND RETURN. C) MITCHELLS PLAIN - BLUE WATERS HOLIDAY RESORT FROM TERMINUS IN MITCHELLS PLAIN (TOWN CENTRE), VIA SWARTKLIP ROAD TO THE MUNICIPAL OFFICE IN BLUE WATERS HOLIDAY RESORT AND RETURN. D) MITCHELLS PLAIN - SWARTKLIP INDUSTRIA FROM TERMINUS IN MITCHELLS PLAIN (TOWN CENTRE) VIA MORGENSTER TO THE TERMINUS AT SWARTKLIP INDUSTRIA AREA AND RETURN. E) MITCHELLS PLAIN - CROSSROADS ******************************** FROM TERMINUS IN MITCHELLS PLAIN (TOWN CENTRE) VIA EISLEBEN ROAD TO TERMINUS IN CROSSROADS AND RETURN. F) MITCHELLS PLAIN TERMINUS - MITCHELLS PLAIN RAILWAY STATION BETWEEN TERMINUS IN MITCHELLS PLAIN (TOWN CENTRE) AND THE RAILWAY STATION IN MITCHELLS PLAIN AND RETURN. G) MITCHELLS PLAIN INTERNAL ROUTE ******************************** LENTEGEUR STATION BUS TERMINUS, LAVENDER ROAD, MERRYDALE ROAD, SNAPDRAGON ROAD, EISLEBEN ROAD, EROS WAY, MITCHELL AVENUE, MORGENSTER ROAD, WESTGATE MALL, MORGENSTER ROAD, DAGBREEK STREET, PARK ROAD, THE CEDARS, WELTEVREDEN, SPINE ROAD, CARAVELLE ROAD, MERRYDALE ROAD, SPINE ROAD, KATDORING STREET 6TH AVENUE 7TH AVENUE, TOWN CENTRE TERMINUS AND RETURN. H) STRANDFONTEIN - BUCK ROAD TERMINUS FROM STRANDFONTEIN (SUBURB OF MITCHELLS PLAIN) VIA STRANDFONTEIN ROAD, FIFTH AVENUE TO BUCK ROAD TERMINUS AND RETURN. I) STRANDFONTEIN - HANOVER PARK TERMINUS FROM STRANDFONTEIN (SUBURB OF MITCHELLS PLAIN) VIA STRANDFONTEIN ROAD, WETTON CIRCLE, LANSDOWNE ROAD TO HANOVER PARK TERMINUS AND RETURN TO STRANDFONTEIN. J) STRANDFONTEIN - MUIZENBERG FROM STRANDFONTEIN (SUBURB OF MITCHELLS PLAIN) VIA BADEN POWELL DRIVE,

ROYAL ROAD, BEACH ROAD TO ATLANTIC ROAD TERMINUS, MUIZENBERG AND RETURN VIA THE SAME ROUTE. K) MITCHELLS PLAIN - ATHLONE INDUSTRIA FROM MITCHELLS PLAIN (TOWN CENTRE) VIA WELTEVREDEN ROAD, LANSDOWNE ROAD, VANGUARD DRIVE, NEW TURFHALL ROAD, DAVID STREET, NOLL STREET, ANGELA STREET AND CLAUDE STREET TO ATHLONE INDUSTRIA AND RETURN VIA THE SAME ROUTE. THE FOLLOWING CONDITIONS ARE IMPOSED ON THIS OPERATING LICENCE IN RESPECT OF SCHEDULED BUS SERVICES. ***** THE OPERATING LICENCE IS ISSUED FOR A PERIOD OF FIVE YEARS OR UNTIL THE CURRENT INTERIM CONTRACT IS REPLACED BY A NEGOTIATED CONTRACT (ENTERED INTO BETWEEN THE CITY OF CAPE TOWN AND THE GOLDEN ARROW BUS SERVICES) AS CONTEMPLATED IN SECTION 41 OF THE NATIONAL LAND TRANSPORT ACT (ACT 5 OF 2009), WHICHEVER OCCURS FIRST. WHERE THE INTERIM CONTRACT BETWEEN THE PROVINCIAL GOVERNMENT AND THE OPERATING LICENCE HOLDER (INCLUDING ALL ADDENDUMS TO THIS CONTRACT) IS TERMINATED, THE OPERATING LICENCE WILL BE CANCELLED SUMMARILY. WHERE THE INTERIM CONTRACT IS AMENDED SO AS TO CHANGE THE AUTHORITY CONVEYED BY THE OPERATING LICENCE, OR TO EXTEND THE DURATION OF THE CONTRACT, THE PROVINCIAL REGULATORY ENTITY MUST AMEND THE OPERATING LICENCE ACCORDINGLY. THE SERVICE TO WHICH THE OPERATING LICENCE RELATES MUST BE PROVIDED IN ACCORDANCE WITH THE VEHICLE OPERATOR AGREEMENT ENTERED INTO BETWEEN THE PROVINCIAL GOVERNMENT AND THE OPERATING LICENCE HOLDER. CHARTER SERVICE ******** 1.FROM POINTS WITHIN A RADIUS OF 20 KM FROM THE OPERATOR'S PLACE OF BUSINESS AT CHRISTOPHER STARK ROAD, ATLANTIS TO PLACES SITUATED WITHIN AN AREA WITH A RADIUS OF 240 KILOMETRES AND RETURN. 2.FROM POINTS WITHIN A RADIUS OF 67 KM FROM THE OPERATOR'S PLACE OF BUSINESS AT 103 BOFORS CIRCLE, EPPING INDUSTRIA TO PLACES SITUATED WITHIN AN AREA WITH A RADIUS OF 240 KILOMETRES AND RETURN. 3. FROM POINTS WITHIN THE MAGISTERIAL DISTRICTS OF BELLVILLE, CAPE TOWN, SIMONSTOWN, WYNBERG, GOODWOOD, KUILS RIVER AND BRACKENFELL TO PLACES SITUATED WITHIN AN AREA WITH A RADIUS OF 240 KILOMETRES AND RETURN 4. FROM POINTS WITHIN A RADIUS OF 20KM FROM MAMRE TO PLACES SITUATED WITHIN AN AREA WITH A RADIUS OF 240 KILOMETRES AND RETURN. CONVEYANCE BY TENDER OR CONTRACT: ************************** CONVEYANCE UNDERTAKEN AS AND WHEN REQUIRED - THE CONVEYANCE BY CONTRACT OR AGREEMENT WITH ANY INDUSTRIAL OR COMMERCIAL CONCERN ON THE FOLLOWING ROUTES: WITHIN THE MAGISTERIAL DISTRICT OF THE CAPE, BELLVILLE, WYNBERG, (A) GOODWOOD, KUILS RIVER AND SIMONSTOWN OF THE EMPLOYEES IN THE EMPLOY OF SUCH CONCERN BETWEEN RESIDENTIAL AREA AND PLACE OF EMPLOYMENT WITHIN THE MAGISTERIAL DISTRICTS OF THE CAPE, BELLVILLE, WYNBERG, GOODWOOD, KUILS RIVER AND SIMONSTOWN ALONG ANY EXISTING BUS ROUTE OPERATED BY THE HOLDER OR ALONG ANY COMBINATION OF SUCH ROUTES WITH A DEVIATION FROM OR TO POINTS SITUATED ON EXISTING BUS ROUTES TO OR FROM POINTS SITUATED WITHIN A RADIUS

OF 3 KM FROM SUCH ROUTES AND RETURN. TIMETABLE: AS AND WHEN REQUIRED. SCALE OF CHARGES: AS CONTRACTED (B) PERSONS ATTENDING SOCIAL FUNCTIONS OR OTHER PLACES OF AMUSEMENT OR SIGHTSEEING TOURS TO PLACES OF INTEREST OR ATTENDING PICNICS AND SPORTS. FROM ANY PLACE SITUATED NOT MORE THAN 2KM FROM ANY OTHER PLACE SITUATED NOT MORE THAN 2 KM FROM AN EXISTING AUTHORISED ROUTE OF THE HOLDER. (C) PERSONS ATTENDING HOSPITALS OR CLINICS FOR THE PURPOSE OF RECEIVING MEDICAL TREATMENT OR UNDERGOING MEDICAL EXAMINATIONS FROM ANY PLACE SITUATED NOT MORE THAN 2 KM FROM ANY EXISTING AUTHORISED ROUTE OR THE HOLDER TO HOSPITALS OR CLINICS SITUATED NOT MORE THAN 2KM FROM AN EXISTING AUTHORISED ROUTE OF THE HOLDER AND RETURN. GENERIC CONDITIONS IMPOSED ON THIS OPERATING LICENCE IN TERMS OF SECTION 57(5) OF THE NLTA 5/2009: A). THAT THE SERVICE AUTHORIZED BY THE OPERATING LICENCE IS PROVIDED WITH Α VEHICLE THAT IS AT ALL TIMES COMPLIANT WITH THE CONDITIONS OF THE NATIONAL ROAD TRAFFIC ACT (93 OF 1996) AND THE NATIONAL LAND TRANSPORT ACT (ACT 5 OF 2009). B).THAT THE SERVICE AUTHORIZED BY THE OPERATING LICENCES IS AT ALL TIMES PROVIDED IN A MANNER THAT IS SAFE FOR PASSENGERS AND THAT PASSENGERS ARE AΤ ALL TIMES TREATED WITH RESPECT AND DIGNITY. C).THAT THE OPERATING LICENCE ONLY BE USED IN RESPECT OF THE VEHICLE SPECIFIED THEREIN. D).THE OPERATOR MUST ENSURE THAT THE DRIVER OF THE VEHICLE SPECIFIED IN THE OPERATING LICENCE IS PROPERLY LICENCED AND HOLD THE REQUIRED PROFESSIONAL DRIVING PERMIT (PRDP). E). THAT THE OPERATOR AND HIS OR HER AUTHORISED EMPLOYEES ALWAYS MAINTAIN GOOD RELATIONS WITH THE GOVERNMENT DEPARTMENTS. F). THE OPERATOR OR HIS OR HER AUTHORISED EMPLOYEES MAY NOT THREATEN OR INTIMIDATE ANY PERSON OR FELLOW OPERATORS. G).WHERE THE OPERATOR OR HIS OR HER AUTHORISED EMPLOYEES IS INVOLVED IN VIOLENT CONFRONTATIONS, THE OPERATING LICENCE WILL BE SUMMARILY CANCELLED USING THE PROVISIONS OF SECTION 79 OF THE NLTA. H).THE OPERATOR AND HIS OR HER AUTHORISED EMPLOYEES MAY NOT DISRUPT ANY GOVERNMENT MEETINGS. I).THE VEHICLE SPECIFIED IN THIS OPERATING LICENCE IS REGISTERED IN THE NAME OF THE OPERATING LICENCE HOLDER J).A DUPLICATE ORIGINAL OPERATING LICENCE MARKED "FOR THE FILE" HAS BEEN ISSUED FOR THE SAME VEHICLE. THE SERIAL NUMBER OF THIS FACE VALUE DOCUMENT IS 3440602. THIS DUPLICATE DOCUMENT MUST BE KEPT IN A SAFE PLACE BY THE OPERATOR (NOT IN THE VEHICLE) AND CANNOT BE USED TO PROVIDE ANY FORM OF PUBLIC TRANSPORT SERVICE. K.WHERE THE ORIGINAL OPERATING LICENCE "MARKED FOR THE VEHICLE" IS LOST OR DAMAGED, THE HOLDER MUST IMMEDIATELY APPLY FOR A DUPLICATE OPERATING LICENCE. THE DUPLICATE ORIGINAL OPERATING LICENCE MARKED "FOR THE FILE" MAY HOWEVER BE USED BY THE OPERATOR DURING COURT CASES TO SHOW THAT THE VEHICLE IS LINKED TO A VALID OPERATING LICENCE.

L).WHERE THE DUPLICATE ORIGINAL OPERATING LICENCE MARKED "FOR THE FILE" ΤS USED TO PROVIDE A PUBLIC TRANSPORT SERVICE WITH A VEHICLE NOT SPECIFIED THEREIN (DIFFERENT REGISTRATION, CHASSIS OR ENGINE NUMBER), THE OPERATING LICENCE WILL BE SUMMARILY WITHDRAWN USING THE PROVISIONS OF SECTION 79 OF THE NATIONAL LAND TRANSPORT ACT (ACT NO.5 OF 2009). IN SUCH CASES, THE OPERATOR WILL HAVE TO SURRENDER BOTH ORIGINAL OPERATING LICENCES AS WELL AS DISTINGUISHING MARKS RELATING TO THE SERVICE. OP.8246982. (2) G.A.B.S. (PTY) LTD ID NO 920123407. (3) DISTRICT: GANYESA. POSTAL ADDRESS: P.O. BOX 1795, CAPE TOWN, 8000. (4) NEW APPLICATION. (5) 1 X 91 PASSENGERS. (6) THE CONVEYANCE OF PERSONS ON A PARTICULAR BUS ROUTE. (7) AUTHORITY: BUS ROUTES: ***** PASSENGERS AND THEIR PERSONAL EFFECTS, LUGGAGE AND PARCELS WITHIN THE MAGISTERIAL DISTRICTS OF THE CAPE, WYNBERG, BELLVILLE, SIMONSTOWN, GOODWOOD AND KUILSRIVER AND PASSENGERS AND THEIR PERSONAL EFFECTS, LUGGAGE AND PARCELS OVER THE FOLLOWING ROUTES CITY - BLOUBERG - MELKBOSSTRAND - FROM RIEBEECK STREET, ADDERLEY STREET, ***** HEERENGRACHT, HERTZOG BOULEVARD, PIROW STREET, NATIONAL ROAD, MARINE DRIVE. PAARDEN ISLAND ROAD, CARLISLE STREET, NEPTUNE STREET, SERVICE ROAD, SECTION STREET, KOEBERG ROAD TO KILLARNEY, THEN BLOUBERG MAIN ROAD, OTTO DU PLESSIS DRIVE, SIR DAVID BAIRD DRIVE, BLOUBERG, THEN ALONG SIR BAIRD DRIVE, OTTO DU PLESSIS DRIVE, 11TH AVENUE (MELKBOSSTRAND), MOSTERT STREET, TO TERMINUS ΤN 6TH AVENUE: RETURNING VIA 6TH AVENUE, OTTO DU PLESSIS DRIVE, THEN SAME ROUTE AS FAR AS HEERENGRACHT, HANS STRIJDOM AVENUE, LONG STREET TO RIEBEECK STREET. SCOTTSDENE (KRAAIFONTEIN) - HOCROFT FARM - DURBANVILLE FROM SCOTTSDENE (KRAAIFONTEIN) ALONG THE OLD PAARL ROAD LEFT INTO AND ALONG THE FISANTEKRAAL - AGTER PAARL ROAD THEN LEFT INTO AND ALONG THE MALMESBURY - DURBANVILLE ROAD TO A TERMINAL POINT IN DURBANVILLE. RETURN VIA THE SAME ROUTE. BELLVILLE STATION - KRAAIFONTEIN - SCOTTSDENE AND DE NOVO FROM BLANCKENBERG STREET AND/OR CHARL MALAN STREET ALONG RAILWAY STREET, WILSHAMER STREET, CHARL MALAN STREET, DURBAN STREET, VOORTREKKER ROAD, OLD PAARL ROAD, AS FAR AS DE NOVO - RETURNING VIA OLD PAARL ROAD, VOORTREKKER ROAD, DURBAN STREET, RAILWAY STREET, BLANCKENBERG STREET AND WILSHAMMER STREET TO CHARL MALAN STREET. BELLVILLE STATION - BLACKHEATH - LAYMORE FARM FROM BELLVILLE STATION, VIA SOUTH STREET, BLANCKENBERG STREET, WILSHAMMER STREET, CHARL MALAN STREET, VOORTREKKER ROAD, STRAND ROAD, STATION ROAD ΤO KUILS RIVER STATION, RETURNING TO STRAND ROAD AND CONTINUING AS FAR AS: A. JUNCTION OF WIMBLEDON ROAD, THEN ALONG WIMBLEDON ROAD TO B.M.C. MOTOR COMPANY WORKS, RETURNING VIA SAME ROUTE TO BELLVILLE STATION. B. LAYMORE FARM, RETURNING VIA SAME ROUTE TO BELLVILLE STATION. EERSTE RIVER - KLEINVLEI ******** FROM EERSTE RIVER STATION VIA THE STRAND ROAD THEN ALONG KLEINVLEI STREET AND KEEROM STREET TO A POINT AT THE END OF THE EXISTING KEEROM STREET NEAR ITS INTERSECTION WITH PROTEA AVENUE. RETURN VIA THE SAME ROUTE TO EERSTE RIVER STATION. MOWBRAY - CALTEX REFINERY - POTSDAM ********************************** FROM MOWBRAY VIA DURBAN ROAD, KLIPFONTEIN ROAD, ATHLONE, KLIPFONTEIN ROAD, VANGUARD DRIVE, GUNNERS CIRCLE, VANGUARD DRIVE AND BOUNDARY ROAD AND MALMESBURY NATIONAL ROAD (N7), TO CALTEX (AFRICA) LIMITED REFINERY AND POTSDAM. KILLARNEY - NUCLEAR POWER STATION AT DUINEFONTEIN FROM THE CAMBRIDGE HOTEL, MILNERTON VIA KOEBERG ROAD TO KILLARNEY THEN VTA BLOUBERG MAIN ROAD, OTTO DU PLESSIS DRIVE, SIR DAVID BAIRD DRIVE, BLOUBERG THEN ALONG SIR DAVID BAIRD DRIVE, OTTO DU PLESSIS DRIVE, 11TH AVENUE (MELKBOSSTRAND) MOSTERT STREET AS FAR AS MELKBOSSTRAND TERMINUS IN 6TH AVENUE THEN ALONG THE DUINEFONTEIN ROAD AS FAR AS THE NUCLEAR POWER STATION AT DUINEFONTEIN. RETURN VIA THE SAME ROUTE. HANOVER PARK - FIRGROVE (DIRECT) FROM FIRGROVE STATION ROAD, INTO VOORTREKKER ROAD PASS FAURE STATION, LEFT INTO THE STELLENBOSCH NATIONAL ROAD, RIGHT INTO OLD STRAND ROAD, LEFT TNTO THE KUILS RIVER NATIONAL ROAD, RIGHT INTO THE SWARTKLIP ROAD, OVER THE RAILWAY CROSSING TO CROSSROADS AT PHILIPPI. ALONG LANSDOWNE ROAD INTO HANOVER PARK AVENUE, SURRAN ROAD, STONELANDS ROAD, LONSTON ROAD, TO A TERMINAL POINT IN LANSPORT ROAD, HANOVER PARK TERMINUS. RETURN VIA THE SAME ROUTE. FIRGROVE - HANOVER PARK (VIA COAST ROAD) FROM FIRGROVE STATION VIA OLD STRAND ROAD LEFT INTO AND ALONG STELLENBOSCH ROAD OVER NATIONAL ROAD (N2) BRIDGE INTO THE COASTAL ROAD (BADEN POWELL DRIVE) RIGHT INTO AND ALONG SWARTKLIP ROAD LEFT INTO LANSDOWNE ROAD RIGHT INTO HEIN ROAD LEFT INTO LANSDOWNE ROAD AS FAR AS HANOVER PARK TERMINUS. RETURN VIA THE SAME ROUTE. DASSENBERG - KILLARNEY ***** FROM DASSENBERG - SIDING AND CHATSWORTH ALONG THE LOCAL ROAD TO ITS INTERSECTION WITH CAPE TOWN/MALMESBURY NATIONAL ROAD (N7) ALONG THE NATIONAL ROAD TO ITS INTERSECTION WITHIN THE ROAD LEADING TO POTSDAM. THROUGH POTSDAM TO AN INTERCHANGE POINT AT KILLARNEY. RETURN VIA SAME ROUTE.

KILLARNEY - HANOVER PARK

***** FROM KILLARNEY VIA KOEBERG ROAD, PLATTERKLOOF ROAD, MALMESBURY NATIONAL ROAD (N7), VANGUARD DRIVE, HEIN ROAD AND LANSDOWNE ROAD TO HANOVER PARK TERMINUS. RETURN VIA SAME ROUTE. DASSENBERG SIDING - CAPE TOWN VIA NATIONAL ROAD ***** FROM DASSENBERG SIDING VIA CHATSWORTH AND GROENRIVIER ONTO AND ALONG THE NATIONAL ROAD (N7), KOEBERG ROAD, VOORTREKKER ROAD, ALBERT ROAD, RUSSEL STREET, SIR LOWRY ROAD, PIROW STREET OVER PIROW BRIDGE TO TERMINAL POINT ON THE CAPE TOWN GOLDEN ACRE. RETURN VIA THE SAME ROUTE, SUBJECT TO THE CONDITION THAT ON THE FORWARD JOURNEY TO CAPE TOWN NO PASSENGERS BE PICKED UP ALONG THE NATIONAL ROAD (N7) AND ON THE RETURN JOURNEY FROM CAPE TOWN NO PASSENGERS BE SET DOWN ALONG THE NATIONAL ROAD (N7). MALMESBURY ROUTE DESCRIPTION: ***** A) MALMESBURY VIA ABBOTSDALE/KILLARNEY - CAPE TOWN DEPART MALMESBURY TERMINUS IN ZAMIA STREET, LEFT JAKARANDA, LEFT UNKNOWN STREET, LEFT IRIS, RIGHT GARDENIA, RIGHT HANEKOM, LEFT LEEUBEKKIE, LEFT HIVICUS, RIGHT GARDENIA, LEFT FRAISIA, LEFT ACRELAAN, RIGHT JAKARANDA, RIGHT ACACIA, LEFT DISIA, RIGHT ABBOTSDALE ROAD, LEFT N7, RIGHT POTSDAM, KOEBERG ROAD, (VIA KILLARNEY) KOEBERG ROAD, RIGHT VOORTREKKER ROAD, RIGHT AROUND SALT RIVER TRAFFIC CIRCLE INTO ALBERT ROAD, NEWMARKET ROAD, STRAND STREET EXT., LEFT BUITEKANT STREET TO CAPE TOWN, GOLDEN ACRE. B) CAPE TOWN - MALOMESBURY VIA KILLARNEY/ABBOTSDALE DEPART FROM CAPE GOLDEN ACRE, TO BUITEKANT STREET RIGHT STRAND STREET EXT. NEWMARKET ROAD, ALBERT ROAD, INTO SALT RIVER TRAFFIC CIRCLE ARUND LEFT VOORTREKKER ROAD, LEFT KOEBERG ROAD (VIA KILLARNEY) KOEBERG ROAD, POTSDAM, LEFT N7 RIGHT ABBOTDALE ROAD, LEFT DISIA, RIGHT ACACIA, LEFT JAKARANDA, LEFT ACRELAAN RIGHT FRAISIA RIGHT GARDENIA LEFT HIVICUS, RIGHT LEEUBEKKIE RIGHT HANEKOM LEFT GARDENIA, LEFT IRIS, RIGHT UNKNOWN STREET, RIGHT JAKARANDA, RIGHT ZAMIA STREET, TO MALMESBURY TERM. C) CAPE TOWN - WESBANK (MALMESBURY) VIA KILLARNEY/ABBOTSDALE DEPART FROM CAPE TOWN TO BUITEKANT STREET RIGHT, RIGHT STRAND STREET EXT., NEWMARKET ROAD, ALBERT ROAD, INTO SALT RIVER TRAFFIC CIRCLE AROUND LEFT VOORTREKKER ROAD, LEFT KOEBERG (VIA KILLARNEY) KOEBERG ROAD, POTSDAM, LEFT N7 RIGHT ABBOTSDALE ROAD, LEFT DISIA, RIGHT ACACIA, LEFT JAKARANDA, LEFT ACRELAAN, RIGHT FRAISIA, RIGHT GARDENIA, LEFT HIVICUS, RIGHT LEEUBEKKIE, RIGHT HANEKOM, LEFT GARDENIA, LEFT IRIS, RIGHT UNKNOWN STREET, RIGHT JAKARANDA, RIGHT ZAMIA STREET, IN VIA MALMESBURY TERM VIA IRIS ROAD, ALPHA, RIGHT MYRTLE ROAD, RIGHT THEN WESTBANK PARKING AREA. D) WESBANK (MALMESBURY) - CAPE TOWN VIA ABBOTSDALE/KILLARNEY DEPART FROM WESBANK PARKING AREA, THEN LEFT MYRTLE ROAD, RIGHT ALPHA, IRIS ROAD VIA MALMESBURY TERMINUS IN ZAMIA STREET, LEFT JAKARANDA, LEFT UNKNOWN STREET, LEFT IRIS, RIGHT GARDENIA, RIGHT HANEKOM, LEFT LEEUBEKKIE, LEFT


No. 35418 607

HIVICUS, RIGHT GARDENIA, LEFT FRAISIA, LEFT ACRELAAN, RIGHT JAKARANDA, RIGHT ACACIA, LEFT DISIA, RIGHT ABBOTSDALE ROAD, LEFT N7, RIGHT POTSDAM, KOEBERG ROAD, (VIA KILLLARNEY) KOEBERG ROAD, RIGHT VOORTREKKER ROAD, RIGHT AROUND SALT RIVER TRAFFIC CIRCLE INTO ALBERT ROAD, NEWMARKET ROAD, STRAND STREET EXT., LEFT BUITEKANT STREET TO CAPE TOWN GOLDEN ACRE. E) MALMESBURY - A.D.E. VIA ABBOTSDALE/KALBASKRAAL/ATLANTIS IND DEPART MALMESBURY TERMINUS IN ZAMIA STREET, LEFT JAKARANDA, LEFT UNKNOWN STREET, LEFT IRIS, RIGHT GARDENIA, RIGHT HANEKOM, LEFT LEEUBEKKIE, LEFT HIVICUS, RIGHT GARDENIA, LEFT FRAISIA, LEFT ACRELAAN, RIGHT JAKARANDA, RIGHT ACACIA, LEFT DISIA, RIGHT ABBOTSDALE ROAD, LEFT N7, LEFT INTO KALBASKRAAL ROAD, THEN RETURN VIA KALBASKRAAL ROAD TOWARDS N7, THEN TURN LEFT ONTO N7, RIGHT KLEIN DASSENBERG DRIVE, RIGHT MELKBOS (ATLANTIS IND), LEFT CHRISTOPHER STARKE, THEN ACROSS CHAREL UYS INTO CHRISTOPHER STARKE, LEFT JOHN VAN NIEKERK, THEN OVER CHAREL UYS INTO JOHAN VAN NIEKERK, THEN RIGHT NEIL HARE, RIGHT CHARLES PIERS, RIGHT VIA WILLIAM GOURLAY TO A.D.E. F) A.D.E. MALMESBURY VIA ATLANTIS IND/KALBASKRAAL/ABBOTSDALE DEPART FROM A.D.E. TO GOURLAY WILLIAM VIA LEFT CHARLES PIERS, LEFT NEIL HARE, THEN LEFT JOHN VAN NIEKERK, INTO CHAREL UYS, THEN OVER JOHAN VAN NIEKERK, CHRISTOPHER STARKE, INTO CHAREL UYS, THEN CHRISTOPHER STARKE, RIGHT (ATLANTIS IND) MELKBOS LEFT KLEIN DASSENBERG DRIVE, LEFT N7 ONTO TURN RIGHT N7 RIGHT TOWARDS KALBASKRAAL ROAD, VIA THEN RETURN RIGHT ABBOTSDALE ROAD, LEFT DISIA, RIGHT ACACIA, LEFT JAKARANDA, LEFT ACRELAAN, RIGHT FRAISIA, RIGHT GARDENIA, LEFT HIVICUS, RIGHT LEEUBEKKIE RIGHT HANEKOM, LEFT GARDENIA, LEFT IRIS, RIGHT UNKNOWN STREET, JAKARANDA, RIGHT ZAMIA STREET, TO MALMESBURY TERM. G) MALMESBURY VIA ABBOTSDALE/KALBASKRAAL/KILLARNEY - CAPE TOWN DEPART MALMESBURY TERMINUS IN ZAMIA STREET, LEFT JAKARANDA, LEFT UNKNOWN STREET, LEFT IRIS, RIGHT GARDENIA, RIGHT HANEKOM, GARDENIA, RIGHT HANEKOM, LEFT LEEUBEKKIE, LEFT HIVICUS, RIGHT GARDENIA, LEFT FRAISIA, LEFT ACRELAAN, RIGHT JAKARANDA, RIGHT ACACIA, LEFT DISIA, RIGHT ABBOTSDALE ROAD, LEFT Ν7, RIGHT POTSDAM, KOEBERG ROAD, (VIA KILLARNEY) KOEBERG ROAD, RIGHT VOORTREKKER ROAD, RIGHT AROUND SALT RIVER TRAFFIC CIRCLE INTO ALBERT ROAD. NEWMARKET ROAD, STRAND STREET EXT., LEFT BUITEKANT STREET TO CAPE TOWN GOLDEN ACRE. H) CAPE TOWN - MALMESBURY VIA KILLARNEY / KALBASKRAAL / ABBOTSDALE DEPART FROM CAPE TOWN GOLDEN ACRE TO BUITEKANT STREET, RIGHT STRAND STREET, EXT NEWMARKET ROAD, ALBERT ROAD, INTO SALT RIVER TRAFFIC CIRCLE AROUND LEFT VOORTREKKER ROAD, LEFT KOEBERG ROAD, (VIA KILLARNEY) KOEBERG ROAD, POTSDAM LEFT N7 RIGHT ABBOTSDALE ROAD, LEFT DISIA LEFT JARKANDA, RIGHT ACRELAAN, RIGHT FRAISIA, RIGHT GARDENIA LEFT HIVICUS, RIGHT LEEUBEKKIE, RIGHT HANEKOM, LEFT GARDENIA, LEFT IRIS RIGHT UNKNOWN STREET, RIGHT JAKARANDA, RIGHT ZAMIA STREET, TO MALMESBURY TERM. I) MALMESBURY - PHILIDELHIA

DEPART MALMESBURY TERMINUS VIA MALMESBURY MAIN ROAD, LEFT OLD MAMRE / DARLING ROAD, LEFT PHILAPDELPHIA ROAD TO PHILADELPHIA TERMINUS. J) PHILADELPHIA - MALMESBURY *********************** DEPART FROM RIGHT PHILAPDELPHIA ROAD TO PHILADELPHIA TERMINUS, RIGHT OLD MAMRE/DARLING ROAD, MALMESBURY TERMINUS VIA MALMESBURY MAIN ROAD. K) MALMESBURY - DASSENBERG VIA ABBOTSDALE/KALBASKRAAL DEPART MALMESBURY TERMINUS IN ZAMIA STREET, LEFT JAKARANDA, LEFT UNKNOWN STREET, LEFT IRIS, RIGHT GARDENIA, RIGHT HANEKOM, LEFT LEEUBEKKIE, LEFT HIVICUS, RIGHT GARDENIA, LEFT FRAISIA, LEFT ACRELAAN, RIGHT JAKARANDA, RIGHT ACACIA, LEFT DISIA, RIGHT ABBOTSDALE ROAD, RIGHT N7 LEFT DASSENBERG MAIN ROAD TO DASSENBERG TERMINUS L) DASSENBERG - MALMESBURY ***** DEPART FROM DASSENBERG TERM TO DASSEBERG MAIN ROAD, RIGHT DARLING ROAD/OLD MAMRE INTO MALMESBURY ROAD, VIA MALMESBURY. M) MALMESBURY - DASSENBERG DEPART MALMESBURY TERMINUS VIA MALMESBURY ROAD LEFT INTO OLD MAMRE/DARLING ROAD, LEFT DASSENBERG MAIN ROAD TO DASSENBERG TERMINUS. N) CHATSWORTH VIA DASSENBERG - MALMESBURY DEPART CHATSWORTH TERMINUS IN QUEENS ROAD, LEFT HUDSONSEN ROAD, RIGHT 1ST AVENUE, LEFT MALMESBURY ROAD, RIGHT LINKS, RIGHT MOUNTVIEW ROAD, RIGHT 2ND AVENUE, LEFT ABBOT STREET, RIGHT 5TH AVENUE INTO CHATSWORTH MAIN ROAD, LEFT DASSENBERG MAIN ROAD, LEFT N7, VIA MALMESBURY ROAD TO MALMESBURY TERMINUS. O) MALMESBURY - CHATSWORTH VIA DASSENBERG DEPART FROM MALMESBURY TERMINUS TO MALMESBURY ROAD VIA N7 RIGHT DASSENBERG MAIN ROAD, RIGHT CHARTWORTH MAIN ROAD, INTO 5TH AVENUE, LEFT ABBOT STREET, RIGHT 2ND AVENUE LEFT MOUNTVIEW ROAD LEFT LINKS, LEFT MALMESBURY ROAD, RIGHT 1ST AVENUE, LEFT HUDSONSEN ROAD, RIGHT QUEENS ROAD, IN CHATWORTH TERM. P) DARLING - MALMESBURY ***** DEPART DARLING TERMINUS IN 17TH AVENUE, LEFT DURBAN ROAD, LEFT CALEDON, RIGHT CHURCH STREET, LEFT INTO OLD MAMRE/DARLING STREET, LEFT MALMESBURY ROAD TO TERMINUS. Q) MALMESBURY - DARLING ****** DEPART FROM TERMINUS TO MALMESBURY RIGHT DARLING/OLD MAMRE INTO RIGHT CHURCH STREET LEFT CALEDON, RIGHT DURBAN ROAD, RIGHT 17TH AVENUE DARLING TERMINUS. MALMESBURY - CAPE TOWN ***** NOT MORE THAN 15 RESIDENTS OF MALMESBURY AND KALBASKRAAL AND RESIDENTS OF MALMESBURY, ABBOTSDALE, KALBASKRAAL AND VAN SCHOORSDRIF - EMPLOYED OR AT SCHOOL IN CAPE TOWN AND VICINITY - BETWEEN WESBANK, MALMESBURY AND THE



STATION DECK, CAPE TOWN VIA - THE SAME ROUTE.



ABBOTSDALE - CAPE TOWN ******* FROM MALMESBURY ALONG NATIONAL ROAD, AS FAR AS ROAD LEADING TO ABBOTSDALE. THEN THROUGH ABBOTSDALE AND KALBASKRAAL BACK INTO AND ALONG THE NATIONAL ROAD, TYGERVALLEY ROAD, KOEBERG ROAD, THROUGH MILNERTON AND BROOKLYN INTO MAITLAND THEN VIA VOORTREKKER ROAD, ALBERT ROAD, RUSSEL STREET, SIR LOWRY ROAD AND PIROW STREET, TO TERMINAL POINT ON THE CAPE TOWN STATION DECK. RETURNING VIA THE SAME ROUTE AS FAR AS THE TERMINAL POINT IN ABBOTSDALE, THEN BACK ONTO AND ALONG THE OLD CAPE TOWN/MALMESBURY ROAD INTO MALMESBURY. PHILADELPHIA - CAPE TOWN FROM MALMESBURY ALONG THE OLD MALMESBURY/CAPE TOWN ROAD AS FAR AS THE ROAD LEADING INTO ABBOTSDALE - RETURNING TO MALMESBURY VIA THE SAME ROUTE AND THEN VIA NATIONAL ROAD, THROUGH PHILADELPHIA TO VAN SCHOORSDRIFT, THEN VTA STEELWATER AND KALKFONTEIN, BACK ONTO AND ALONG THE NATIONAL ROAD AND KOEBERG ROAD, THROUGH MILNERTON INTO MAITLAND, THEN VIA VOORTREKKER ROAD, ALBERT ROAD, RUSSEL STREET, SIR LOWRY ROAD AND PIROW STREET TO TERMINAL POINT ON THE CAPE TOWN STATION DECK. RETURNING VIA THE SAME ROUTE AS FAR AS THE TERMINAL POINT IN ABBOTSDALE THEN BACK ONTO AND ALONG THE NATIONAL ROAD INTO MALMESBURY. KALBASKRAAL - CAPE TOWN ***** FROM MALMESBURY ALONG OLD MALMESBURY/CAPE TOWN ROAD INTO ABBOTSDALE THEN RETURNING TO AND ALONG SAME ROAD THROUGH KALBASKRAAL ONTO AND ALONG THE NATIONAL ROAD, TIGERVALLEY ROAD AND KOEBERG ROAD, THROUGH MILNERTON INTO MAITLAND THEN VIA VOORTREKKER ROAD, ALBERT ROAD, RUSSEL STREET, SIR LOWRY ROAD, PIROW STREET TO TERMINAL POINT ON THE CAPE TOWN STATION DECK. RETURNING VIA THE SAME ROUTE. MALMESBURY - CAPE TOWN (NATIONAL ROAD) ********************************* FROM MALMESBURY ALONG NATIONAL ROAD AND KOEBERG ROAD, THROUGH MILNERTON INTO MAITLAND THEN VIA VOORTREKKER ROAD, ALBERT ROAD, RUSSEL STREET, SIR LOWRY ROAD, PIROW STREET TO TERMINAL POINT ON THE CAPE TOWN STATION DECK. RETURN VIA THE SAME ROUTE. MAMRE - CAPE TOWN (VIA PELLA) -**** FROM MAMRE VIA MAMRE LOCAL ROAD, DARLING ROAD AND MISSION ROAD TO PELLA, BACK ONTO AND ALONG THE DARLING ROAD AND CAPE TOWN/MALMESBURY NATIONAL ROAD, ALONG NATIONAL ROAD AND KOEBERG ROAD THROUGH POTSDAM, KILLARNEY, MILNERTON AND BROOKLYN ONTO VOORTREKKER ROAD, NEWMARKET STREET, RUSSEL STREET, SIR LOWRY ROAD, PIROW STREET, OVER PIROW BRIDGE TO TERMINAL POINT ON CAPE TOWN STATION DECK. RETURN VIA THE SAME ROUTE. MAMRE - CAPE TOWN VIA PELLA, PAARL/CAPE TOWN AND MALMESBURY/CAPE TOWN NATIONAL ROAD: * * FROM MAMRE VIA LOCAL ROAD, DARLING ROAD AND MISSION ROAD INTO PELLA, THEN VIA DARLING ROAD, MALMESBURY/CAPE TOWN NATIONAL ROAD, PAARL/CAPE TOWN NATIONAL ROAD, KOEBERG ROAD, VOORTREKKER ROAD, ALBERT ROAD, NEWMARKET STREET, RUSSEL STREET, SIR LOWRY ROAD, PIROW STREET OVER PIROW BRIDGE TO

CAPE TOWN STATION DECK. RETURN VIA THE SAME ROUTE.

MAMRE - CAPE TOWN (VIA MELKBOSSTRAND)

FROM MAMRE VIA MAMRE LOCAL ROAD AND DARLING ROAD TO ITS INTERSECTION WITH CAPE TOWN/DARLING ROAD, ALONG MELKBOSSTRAND/DARLING ROAD TO MELKBOSSTRAND, THEN ALONG THE COAST ROAD TO BLOUBERGSTRAND, THEN VIA KILLARNEY, MILNERTON AND BROOKLYN ONTO VOORTREKKER ROAD AT MAITLAND, CONTINUING ALONG VOORTREKKER ROAD, ALBERT ROAD, NEWMARKET STREET, RUSSEL STREET, SIR LOWRY ROAD, PIROW STREET OVER PIROW BRIDGE TO TERMINAL POINT ON THE CAPE TOWN STATION DECK. RETURN VIA THE SAME ROUTE. MAMRE - CAPE TOWN (VIA DASSENBERG, CHATSWORTH AND ADDERLEY ROAD) FROM MAMRE VIA SAXONWORLD, CHATSWORTH AND DASSENBERG ONTO NATIONAL ROAD, THEN VIA PHILADELPHIA, ADDERLEY ROAD, DURBANVILLE, BELLVILLE, VOORTREKKER ROAD, ALBERT ROAD, NEWMARKET STREET, RUSSEL STREET, SIR LOWRY ROAD, PIROW STREET OVER PIROW BRIDGE TO TERMINAL POINT ON THE CAPE TOWN STATION DECK. RETURN VIA THE SAME ROUTE. DARLING - MAMRE - CAPE TOWN (VIA PAARDEN EILAND) FROM TERMINAL POINT AT THE ENTRANCE TO THE TOWNSHIP AT DARLING, THROUGH MAMRE ALONG DARLING ROAD TO ITS JUNCTION WITH THE MALMESBURY/CAPE TOWN NATIONAL ROAD, THEN VIA POTSDAM, KILLARNEY, MILNERTON, KOEBERG ROAD, WYATT STREET (PAARDEN EILAND) SECTION STREET, MARINE DRIVE, TABLE BAY BOULEVARD (WOODSTOCK), LOWER CHURCH STREET, NEW MARKET STREET, RUSSEL STREET, SIR LOWRY ROAD, PIROW STREET, PIROW BRIDGE TO TERMINAL POINT ON CAPE TOWN STATION DECK. RETURN VIA THE SAME ROUTE. NYANGA/GUGULETU TO CALTEX REFINERY/POTSDAM ***** FROM NYANGA TERMINUS VIA GUGULETU AND ROADS NY6 AND NY1 TO KLIPFONTEIN ROAD THEN VIA: (A) VANGUARD DRIVE (AND LANGA) AND GUNNERS CIRCLE; AND/OR (B) NYANGA WEST ROAD, BOUNDARY ROAD, VANGUARD DRIVE, MALMESBURY NATIONAL ROAD TO CALTEX (AFRICA) LIMITED REFINERY AND POTSDAM AND RETURN VIA THE SAME ROUTE. MFULENI TO KUILS RIVER STATION VIA BLACKHEATH STATION: ROUTE A:- FROM MFULENI TOWNSHIP VIA UNNAMED ACCESS ROAD. FROM TOWNSHIP, UNNAMED ROAD, UNNAMED ROAD, UNNAMED ROAD, UNNAMED ROAD, UNNAMED ROAD, UNNAMED ROAD, MAIN ROAD, CAMPAGNE STREET, FABRIEK STREET, UNNAMED ROAD, SAMMY ROAD, STATION ROAD. RETURN VIA THE SAME ROUTE. ROUTE B - MFULENI TO KUILS RIVER STATION VIA NOOIENSFONTEIN ROAD - FROM MFULENI TOWNSHIPS VIA UNNAMED ROAD. FROM TOWNSHIPS, UNNAMED ROAD, NOOIENSFONTEIN ROAD, RAILWAY BRIDGE, DE KUILERN STREET, MURRAY STREET, UNNAMED ROAD, SAMMY ROAD, STATION ROAD. RETURN VIA THE SAME ROUTE. ROUTE C: - MFULENI - NYANGA AND GUGULETU - FROM MFULENI VIA UNNAMED ROAD, THEN ALONG OLD STRAND - CAPE TOWN ROAD TO ITS JUNCTION WITH NATIONAL ROAD N2 AT SWARTKLIP JUNCTION. THEN VIA NATIONAL ROAD N2 AS FAR AS BORCHARDS QUARRY ROAD. THEN ALONG BORCHARDS QUARRY ROAD, NY108, OWEN DRIVE, MILLERS STREET, ZWELITSHA DRIVE, SITHANDATU AVENUE, TERMINUS STREET, NY78, NY1, NY109 TO TERMINUS AT HEIDEVELD STATION. RETURN JOURNEY VIA THE SAME ROUTE. ROUTE D - MFULENI - FAURE - FROM MFULENI VIA UNNAMED ROAD THEN ALONG OLD CAPE TOWN - STRAND ROAD AS FAR AS FAURE. RETURN VIA THE SAME ROUTE. KHAYELITSHA - SOMERSET WEST ***** FROM KHAYELITSHA BUS TERMINUS VIA KHAYELITSHA, LINK ROAD TO SITE C (SITE

SERVICE CAMP), THROUGH SITE C TO SWARTKLIP ROAD, RIGHT ONTO KUILS RIVER FREEWAY, ONTO N2 TOWARDS SOMERSET WEST, LEFT R44, RIGHT MAIN ROAD, RIGHT CHURCH STREET TO SOMERSET WEST BUS TERMINUS. RETURN OVER THE REVERSE OF THE ABOUT ROUTE. ATLANTIS ****** A) ATLANTIS - SAXONSEA (INTERNAL) ****** FROM C/O STARKE AND C. UYS VIA C UYS, KERRIA STREET, GARDENIA STREET, OVER CHAREL UYS STREET INTO GARDENIA STREET, GROSVENORE, PALMER, MEERMIN, REYGERSDAL, CHAREL UYS, SAMPSON RIGHT AROUND WESFLEUR, ANNA LANE VIA GROSVENOR TO SAXONSEA TERMINUS AND RETURN. B) ATLANTIS - CNR HEIN AND KLIPFONTEIN ROAD, CAPE TOWN METROPOLITAN AREA ** DEPART SAXONSEA TERMINUS, GROSVENOR, ANNA LANE, BRUTUS, CHAREL UYS, REYGERSDAL, MEERMIN, PALMER AVENUE, GROSVENOR INTO GARDENIA, KERRIA, CHAREL UYS, DASSENBERG DRIVE, WESTCOAST ROAD, BLAAUWBERG (VIA TABLE VIEW SHOPPING CENTRE), KOEBERG ROAD, (VIA KILLARNEY TERMINUS), MONTAGUE DRIVE, BOSMANDAM ROAD, N7, VANGUARD DRIVE, KLIPFONTEIN ROAD, HEINS ROAD, LANSDOWNE ROAD, OTTERY ROAD, LONEDOWN ROAD, STONELANDS ROADS, SURREN ROAD, HANOVER PARK TERMINUS AND RETURN. C) ATLANTIS (WESFLEUR) - MAMRE AND RETURN FROM A.D.E. VIA WILLIAM GOURLAY, CHARLES PIERS, NIEL HARE ROAD, JOHN VAN NIEKERK STREET, CHAREL UYS DRIVE, CHRISTOPHER STARKE, CHAREL UYS DRIVE, OLD MAMRE/DARLING ROAD, MAMRE MAIN ROAD, AROUND TRAFFIC CIRCLE, ENON ROAD, PARADISE ROAD, SILVERSTREAM ROAD, TO CNR. OLD MAMRE/DARLING ROAD AND RETURN. D) ATLANTIS (WESFLEUR) - MALMESBURY AND RETURN FROM A.D.E. VIA WILLIAM GOURLAY, CHARLES PIERS, NIEL HARE ROAD, JOHN VAN NIEKERK STREET, CHAREL UYS, JOHAN VAN NIEKERK STREET, CHRISTOPHER STARKE, CHAREL UYS, MELKBOS STREET (ATLANTIS INDUSTRIA), KLEIN DASSENBERG DRIVE, N7TOWARDS KALBASKRAAL ROAD, ONTO KALBASKRAAL ROAD, N7, ABBOTSDALE ROAD, DISIA STREET, ACACIA STREET, JAKARANDA STREET, ACRELAAN, FRAISIA STREET, GARDENIA STREET, HIVICUS STREET, LEEUBEKKIE STREET, HANEKOM STREET, GARDENIA STREET, IRIS STREET, JAKARANDA STREET, ZAMIA STRAAT, MALMESBURY TERMINUS AND RETURN. TO AND FROM MITCHELLS PLAIN ***** A) MITCHELLS PLAIN - NYANGA STATION ********* FROM THE TERMINUS IN MITCHELLS PLAIN (TOWN CENTRE), EISLEBEN ROAD OR WELTEVREDEN ROAD, LANSDOWNE ROAD, DUINEFONTEIN ROAD, NYANGA STATION AND RETURN. B) MITCHELLS PLAIN - MANNENBERG TERMINUS *****

MITCHELLS PLAIN TERMINUS (TOWN CENTRE), EISLEBEN ROAD OR WELTEVREDEN ROAD, LANSDOWNE ROAD, VYGEKRAAL STREET, MANENBERG TERMINUS AND RETURN. C) MITCHELLS PLAIN - BLUE WATERS HOLIDAY RESORT FROM TERMINUS IN MITCHELLS PLAIN (TOWN CENTRE), VIA SWARTKLIP ROAD TO THE MUNICIPAL OFFICE IN BLUE WATERS HOLIDAY RESORT AND RETURN. D) MITCHELLS PLAIN - SWARTKLIP INDUSTRIA FROM TERMINUS IN MITCHELLS PLAIN (TOWN CENTRE) VIA MORGENSTER TO THE TERMINUS AT SWARTKLIP INDUSTRIA AREA AND RETURN. E) MITCHELLS PLAIN - CROSSROADS ***** FROM TERMINUS IN MITCHELLS PLAIN (TOWN CENTRE) VIA EISLEBEN ROAD TO TERMINUS IN CROSSROADS AND RETURN. F) MITCHELLS PLAIN TERMINUS - MITCHELLS PLAIN RAILWAY STATION BETWEEN TERMINUS IN MITCHELLS PLAIN (TOWN CENTRE) AND THE RAILWAY STATION IN MITCHELLS PLAIN AND RETURN. G) MITCHELLS PLAIN INTERNAL ROUTE LENTEGEUR STATION BUS TERMINUS, LAVENDER ROAD, MERRYDALE ROAD, SNAPDRAGON ROAD, EISLEBEN ROAD, EROS WAY, MITCHELL AVENUE, MORGENSTER ROAD, WESTGATE MALL, MORGENSTER ROAD, DAGBREEK STREET, PARK ROAD, THE CEDARS, WELTEVREDEN, SPINE ROAD, CARAVELLE ROAD, MERRYDALE ROAD, SPINE ROAD, KATDORING STREET 6TH AVENUE 7TH AVENUE, TOWN CENTRE TERMINUS AND RETURN. H) STRANDFONTEIN - BUCK ROAD TERMINUS FROM STRANDFONTEIN (SUBURB OF MITCHELLS PLAIN) VIA STRANDFONTEIN ROAD, FIFTH AVENUE TO BUCK ROAD TERMINUS AND RETURN. I) STRANDFONTEIN - HANOVER PARK TERMINUS FROM STRANDFONTEIN (SUBURB OF MITCHELLS PLAIN) VIA STRANDFONTEIN ROAD, WETTON CIRCLE, LANSDOWNE ROAD TO HANOVER PARK TERMINUS AND RETURN TO STRANDFONTEIN. J) STRANDFONTEIN - MUIZENBERG FROM STRANDFONTEIN (SUBURB OF MITCHELLS PLAIN) VIA BADEN POWELL DRIVE, ROYAL ROAD, BEACH ROAD TO ATLANTIC ROAD TERMINUS, MUIZENBERG AND RETURN VTA THE SAME ROUTE. K) MITCHELLS PLAIN - ATHLONE INDUSTRIA FROM MITCHELLS PLAIN (TOWN CENTRE) VIA WELTEVREDEN ROAD, LANSDOWNE ROAD, VANGUARD DRIVE, NEW TURFHALL ROAD, DAVID STREET, NOLL STREET, ANGELA STREET AND CLAUDE STREET TO ATHLONE INDUSTRIA AND RETURN VIA THE SAME ROUTE. THE FOLLOWING CONDITIONS ARE IMPOSED ON THIS OPERATING LICENCE IN RESPECT OF SCHEDULED BUS SERVICES. THE OPERATING LICENCE IS ISSUED FOR A PERIOD OF FIVE YEARS OR UNTIL THE CURRENT INTERIM CONTRACT IS REPLACED BY A NEGOTIATED CONTRACT (ENTERED INTO BETWEEN THE CITY OF CAPE TOWN AND THE GOLDEN ARROW BUS SERVICES) AS CONTEMPLATED IN SECTION 41 OF THE NATIONAL LAND TRANSPORT ACT (ACT 5 OF 2009), WHICHEVER OCCURS FIRST. WHERE THE INTERIM CONTRACT BETWEEN THE PROVINCIAL GOVERNMENT AND THE OPERATING LICENCE HOLDER (INCLUDING ALL ADDENDUMS TO THIS CONTRACT) IS

TERMINATED, THE OPERATING LICENCE WILL BE CANCELLED SUMMARILY. WHERE THE INTERIM CONTRACT IS AMENDED SO AS TO CHANGE THE AUTHORITY CONVEYED BY THE OPERATING LICENCE, OR TO EXTEND THE DURATION OF THE CONTRACT, THE PROVINCIAL REGULATORY ENTITY MUST AMEND THE OPERATING LICENCE ACCORDINGLY. THE SERVICE TO WHICH THE OPERATING LICENCE RELATES MUST BE PROVIDED IN ACCORDANCE WITH THE VEHICLE OPERATOR AGREEMENT ENTERED INTO BETWEEN THE PROVINCIAL GOVERNMENT AND THE OPERATING LICENCE HOLDER. CHARTER SERVICE ********* 1.FROM POINTS WITHIN A RADIUS OF 20 KM FROM THE OPERATOR'S PLACE OF BUSINESS AT CHRISTOPHER STARK ROAD, ATLANTIS TO PLACES SITUATED WITHIN AN AREA WITH A RADIUS OF 240 KILOMETRES AND RETURN. 2.FROM POINTS WITHIN A RADIUS OF 67 KM FROM THE OPERATOR'S PLACE OF BUSINESS AT 103 BOFORS CIRCLE, EPPING INDUSTRIA TO PLACES SITUATED WITHIN AN AREA WITH A RADIUS OF 240 KILOMETRES AND RETURN. 3. FROM POINTS WITHIN THE MAGISTERIAL DISTRICTS OF BELLVILLE, CAPE TOWN, SIMONSTOWN, WYNBERG, GOODWOOD, KUILS RIVER AND BRACKENFELL TO PLACES SITUATED WITHIN AN AREA WITH A RADIUS OF 240 KILOMETRES AND RETURN 4.FROM POINTS WITHIN A RADIUS OF 20KM FROM MAMRE TO PLACES SITUATED WITHIN AN AREA WITH A RADIUS OF 240 KILOMETRES AND RETURN. CONVEYANCE BY TENDER OR CONTRACT: CONVEYANCE UNDERTAKEN AS AND WHEN REQUIRED - THE CONVEYANCE BY CONTRACT OR AGREEMENT WITH ANY INDUSTRIAL OR COMMERCIAL CONCERN ON THE FOLLOWING ROUTES: (A) WITHIN THE MAGISTERIAL DISTRICT OF THE CAPE, BELLVILLE, WYNBERG, GOODWOOD, KUILS RIVER AND SIMONSTOWN OF THE EMPLOYEES IN THE EMPLOY OF SUCH CONCERN BETWEEN RESIDENTIAL AREA AND PLACE OF EMPLOYMENT WITHIN THE MAGISTERIAL DISTRICTS OF THE CAPE, BELLVILLE, WYNBERG, GOODWOOD, KUILS RIVER AND SIMONSTOWN ALONG ANY EXISTING BUS ROUTE OPERATED BY THE HOLDER OR ALONG ANY COMBINATION OF SUCH ROUTES WITH A DEVIATION FROM OR TO POINTS SITUATED ON EXISTING BUS ROUTES TO OR FROM POINTS SITUATED WITHIN A RADIUS OF 3 KM FROM SUCH ROUTES AND RETURN. TIMETABLE: AS AND WHEN REQUIRED. SCALE OF CHARGES: AS CONTRACTED (B) PERSONS ATTENDING SOCIAL FUNCTIONS OR OTHER PLACES OF AMUSEMENT OR SIGHTSEEING TOURS TO PLACES OF INTEREST OR ATTENDING PICNICS AND SPORTS. FROM ANY PLACE SITUATED NOT MORE THAN 2KM FROM ANY OTHER PLACE SITUATED NOT MORE THAN 2 KM FROM AN EXISTING AUTHORISED ROUTE OF THE HOLDER. (C) PERSONS ATTENDING HOSPITALS OR CLINICS FOR THE PURPOSE OF RECEIVING MEDICAL TREATMENT OR UNDERGOING MEDICAL EXAMINATIONS FROM ANY PLACE SITUATED NOT MORE THAN 2 KM FROM ANY EXISTING AUTHORISED ROUTE OR THE HOLDER TO HOSPITALS OR CLINICS SITUATED NOT MORE THAN 2KM FROM AN EXISTING AUTHORISED ROUTE OF THE HOLDER AND RETURN. GENERIC CONDITIONS IMPOSED ON THIS OPERATING LICENCE IN TERMS OF SECTION 57(5) OF THE NLTA 5/2009: A).THAT THE SERVICE AUTHORIZED BY THE OPERATING LICENCE IS PROVIDED WITH Α

VEHICLE THAT IS AT ALL TIMES COMPLIANT WITH THE CONDITIONS OF THE NATIONAL. ROAD TRAFFIC ACT (93 OF 1996) AND THE NATIONAL LAND TRANSPORT ACT (ACT 5 OF 2009). B).THAT THE SERVICE AUTHORIZED BY THE OPERATING LICENCES IS AT ALL TIMES PROVIDED IN A MANNER THAT IS SAFE FOR PASSENGERS AND THAT PASSENGERS ARE AТ ALL TIMES TREATED WITH RESPECT AND DIGNITY. C).THAT THE OPERATING LICENCE ONLY BE USED IN RESPECT OF THE VEHICLE SPECIFIED THEREIN. D).THE OPERATOR MUST ENSURE THAT THE DRIVER OF THE VEHICLE SPECIFIED IN THE OPERATING LICENCE IS PROPERLY LICENCED AND HOLD THE REOUIRED PROFESSIONAL DRIVING PERMIT (PRDP). E). THAT THE OPERATOR AND HIS OR HER AUTHORISED EMPLOYEES ALWAYS MAINTAIN GOOD RELATIONS WITH THE GOVERNMENT DEPARTMENTS. F). THE OPERATOR OR HIS OR HER AUTHORISED EMPLOYEES MAY NOT THREATEN OR INTIMIDATE ANY PERSON OR FELLOW OPERATORS. G).WHERE THE OPERATOR OR HIS OR HER AUTHORISED EMPLOYEES IS INVOLVED IN VIOLENT CONFRONTATIONS, THE OPERATING LICENCE WILL BE SUMMARILY CANCELLED USING THE PROVISIONS OF SECTION 79 OF THE NLTA. H).THE OPERATOR AND HIS OR HER AUTHORISED EMPLOYEES MAY NOT DISRUPT ANY GOVERNMENT MEETINGS. I).THE VEHICLE SPECIFIED IN THIS OPERATING LICENCE IS REGISTERED IN THE NAME OF THE OPERATING LICENCE HOLDER J).A DUPLICATE ORIGINAL OPERATING LICENCE MARKED "FOR THE FILE" HAS BEEN ISSUED FOR THE SAME VEHICLE. THE SERIAL NUMBER OF THIS FACE VALUE DOCUMENT IS 3440602. THIS DUPLICATE DOCUMENT MUST BE KEPT IN A SAFE PLACE BY THE OPERATOR (NOT IN THE VEHICLE) AND CANNOT BE USED TO PROVIDE ANY FORM OF PUBLIC TRANSPORT SERVICE. K.WHERE THE ORIGINAL OPERATING LICENCE "MARKED FOR THE VEHICLE" IS LOST OR DAMAGED, THE HOLDER MUST IMMEDIATELY APPLY FOR A DUPLICATE OPERATING LICENCE. THE DUPLICATE ORIGINAL OPERATING LICENCE MARKED "FOR THE FILE" MAY HOWEVER BE USED BY THE OPERATOR DURING COURT CASES TO SHOW THAT THE VEHICLE IS LINKED TO A VALID OPERATING LICENCE. L).WHERE THE DUPLICATE ORIGINAL OPERATING LICENCE MARKED "FOR THE FILE" TS USED TO PROVIDE A PUBLIC TRANSPORT SERVICE WITH A VEHICLE NOT SPECIFIED THEREIN (DIFFERENT REGISTRATION, CHASSIS OR ENGINE NUMBER), THE OPERATING LICENCE WILL BE SUMMARILY WITHDRAWN USING THE PROVISIONS OF SECTION 79 OF THE NATIONAL LAND TRANSPORT ACT (ACT NO.5 OF 2009). IN SUCH CASES, THE OPERATOR WILL HAVE TO SURRENDER BOTH ORIGINAL OPERATING LICENCES AS WELL AS DISTINGUISHING MARKS RELATING TO THE SERVICE. OP.8246988. (2) WENTZEL MICHELLE PRELENE MP ID NO 6909290176086. (3) DISTRICT: ROBERTSON. POSTAL ADDRESS: HOPLEYLAAN 6, ROBERTSON, 6705. (4) NEW APPLICATION. (5) 1 X 26 PASSENGERS. (6) THE CONVEYANCE OF OTHER. (7) AUTHORITY: STAFF SERVICE _____ FROM ROBERTSON WINERY TO RESIDENCE WITHIN ROBERTSON AND BACK. SCHOLAR TRANSPORT _____

FROM MCGREGOR TO SHOOLS IN ROBERTSON AND BACK.

ORGANISED GROUP _____ ORGANISED GROUPS AND PERSONAL BELONGINGS FROM POINTS WITHIN THE MUNICIPAL AREA OF ROBERTSON TO PLACES WITHIN THE RSA AND BACK TO WHERE THEY WERE TRANSPORTED FROM. OP.8246989. (2) NCAPAYI K K ID NO 8310255757085. (3) DISTRICT: WYNBERG. POSTAL ADDRESS: NY 61, N0100, GUGULETU, 7750 C/O CONSTANTIA - WYNBERG TAXI ASSO 207 TALAIN BUILDING, MAYNARD ROAD, WYNBERG, 7800. (4) NEW APPLICATION. (5) 1 X 14 PASSENGERS. (6) THE CONVEYANCE OF TAXI PASSENGERS. (7) AUTHORITY: 19.WYNBERG - CONSTANTIA _____ FROM TAXI RANK IN STATION ROAD WYNBERG, INTO MAYNARD ROAD, LEFT INTO MAIN ROAD, RIGHT INTO CONSTANTIA ROAD, RIGHT INTO ALPHEN ROAD, LEFT INTO BROMMERSVLEI ROAD, LEFT INTO MAIN ROAD INTO CONSTANTIA AND RETURN ALONG THE SAME ROUTE. 563.WYNBERG - CONSTANTIA ------FROM TAXI RANK AT WYNBERG RAILWAY STATION WYNBERG, INTO STATION ROAD, INTO MAYNARD ROAD, LEFT INTO MAIN ROAD, RIGHT INTO DESSIE ROAD, INTO GABRIEL ROAD, RIGHT INTO DOORDRIFT ROAD, INTO SPAANSCHEMAT RIVER ROAD, LEFT INTO KENDAL ROAD, RIGHT INTO EDISON ROAD, INTO HUXLEY ROAD, RIGHT INTO LADIES MILE ROAD, LEFT INTO SPAANSCHEMAT RIVER ROAD CONSTANTIA AND RETURN AS FOLLOWS: RIGHT INTO NOVA CONSTANTIA ROAD, INTO NOVA KLEIN, INTO CRAFT ROAD, INTO PAGGELSVLEI ROAD, INTO CONSTANTIA MAIN ROAD TO CONSTANTIA NECK, INTO CONSTANTIA MAIN ROAD TO WYNBERG RAILWAY STATION WYNBERG SUBJECT TO THE CONDITION THAT NO PASSENGERS ARE PICKED UP AT CONSTANTIA NECK AND THAT VEHICLES MAY NOT ENTER CONSTANTIA VILLAGE 295.WYNBERG - RETREAT _____ FROM TAXI RANK AT WYNBERG RAILWAY STATION, INTO MAYNARD ROAD, LEFT INTO MAIN ROAD, STRAIGHT DOWN MAIN ROAD, LEFT INTO ZWAANS ROAD, LEFT INTO RETREAT RAILWAY STATION AND RETURN ALONG THE SAME ROUTE SUBJECT TO THE CONDITION THAT ON THE FORWARD JOURNEY NO PASSENGERS WILL BE PICKED UP AFTER LEAVING WYNBERG AND FURTHER THAT THE PASSENGERS ARE ONLY DROPPED OFF AT RETREAT RAILWAY STATION. H70.WYNBERG - CONSTANTIA: SWEETVALLEY _____ FROM STATION ROAD WYNBERG TAXI RANK, LEFT INTO MAYNARD ROAD, RIGHT INTO DESSIE ROAD, LEFT INTO GABRIEL ROAD, RIGHT INTO DOORDRIFT ROAD, LEFT INTO VAN RHYN ROAD, LEFT INTO WALLOON ROAD, LEFT INTO KENDAL ROAD, RIGHT INTO EDISON DRIVE, RIGHT INTO HUXLEY DRIVE, LEFT INTO LADIES MILE AND AT TRAFFIC CIRCLE PROCEED LEFT INTO FIRGROVE ROAD AND DROP-OFF, THEN PROCEED ON FIRGROVE STRAIGHT INTO HEERENGRACHT ROAD, RIGHT INTO LADIES MILE AND DROP-OFF ONLY, THEN PROCEED LEFT 0INTO FIRGROVE ROAD AT TRAFFIC CIRCLE, LEFT INTO SPAANSCHEMAT RIVER ROAD, WHICH BECOMES ORPEN ROAD, DROP-OFF ONLY. BEFORE TOKAI ROAD, CONTINUE AROUND TRAFFIC CIRCLE . OP.8246990. (2) DINGALUBALA NELSON MALAN NM ID NO 5003255491085. (3)

OP.8246990. (2) DINGALUBALA NELSON MALAN NM ID NO 5003255491085. (3) DISTRICT: WYNBERG. POSTAL ADDRESS: 35 PEARLANE, CONSTANTIA, 7800 C/O CONSTANTIA - WYNBERG TAXI ASSO 207 TALAIN BUILDING, MAYNARD ROAD, WYNBERG, 7800. (4) NEW APPLICATION. (5) 1 X 14 PASSENGERS. (6) THE CONVEYANCE OF TAXI PASSENGERS. (7) AUTHORITY: 19.WYNBERG - CONSTANTIA _____ FROM TAXI RANK IN STATION ROAD WYNBERG, INTO MAYNARD ROAD, LEFT INTO MAIN ROAD, RIGHT INTO CONSTANTIA ROAD, RIGHT INTO ALPHEN ROAD, LEFT INTO BROMMERSVLEI ROAD, LEFT INTO MAIN ROAD INTO CONSTANTIA AND RETURN ALONG THE SAME ROUTE. 563.WYNBERG - CONSTANTIA _____ FROM TAXI RANK AT WYNBERG RAILWAY STATION WYNBERG, INTO STATION ROAD, INTO MAYNARD ROAD, LEFT INTO MAIN ROAD, RIGHT INTO DESSIE ROAD, INTO GABRIEL ROAD, RIGHT INTO DOORDRIFT ROAD, INTO SPAANSCHEMAT RIVER ROAD, LEFT INTO KENDAL ROAD, RIGHT INTO EDISON ROAD, INTO HUXLEY ROAD, RIGHT INTO LADIES MILE ROAD, LEFT INTO SPAANSCHEMAT RIVER ROAD CONSTANTIA AND RETURN AS FOLLOWS: RIGHT INTO NOVA CONSTANTIA ROAD, INTO NOVA KLEIN, INTO CRAFT ROAD, INTO PAGGELSVLEI ROAD, INTO CONSTANTIA MAIN ROAD TO CONSTANTIA NECK, INTO CONSTANTIA MAIN ROAD TO WYNBERG RAILWAY STATION WYNBERG SUBJECT TO THE CONDITION THAT NO PASSENGERS ARE PICKED UP AT CONSTANTIA NECK AND THAT VEHICLES MAY NOT ENTER CONSTANTIA VILLAGE 295.WYNBERG - RETREAT _____ FROM TAXI RANK AT WYNBERG RAILWAY STATION, INTO MAYNARD ROAD, LEFT INTO MAIN ROAD, STRAIGHT DOWN MAIN ROAD, LEFT INTO ZWAANS ROAD, LEFT INTO RETREAT RAILWAY STATION AND RETURN ALONG THE SAME ROUTE SUBJECT TO THE CONDITION THAT ON THE FORWARD JOURNEY NO PASSENGERS WILL BE PICKED UP AFTER LEAVING WYNBERG AND FURTHER THAT THE PASSENGERS ARE ONLY DROPPED OFF AT RETREAT RAILWAY STATION. H70.WYNBERG - CONSTANTIA: SWEETVALLEY _____ FROM STATION ROAD WYNBERG TAXI RANK, LEFT INTO MAYNARD ROAD, RIGHT INTO DESSIE ROAD, LEFT INTO GABRIEL ROAD, RIGHT INTO DOORDRIFT ROAD, LEFT INTO VAN RHYN ROAD, LEFT INTO WALLOON ROAD, LEFT INTO KENDAL ROAD, RIGHT INTO EDISON DRIVE, RIGHT INTO HUXLEY DRIVE, LEFT INTO LADIES MILE AND AT TRAFFIC CIRCLE PROCEED LEFT INTO FIRGROVE ROAD AND DROP-OFF, THEN PROCEED ON FIRGROVE STRAIGHT INTO HEERENGRACHT ROAD, RIGHT INTO LADIES MILE AND DROP-OFF ONLY, THEN PROCEED LEFT 0INTO FIRGROVE ROAD AT TRAFFIC CIRCLE, LEFT INTO SPAANSCHEMAT RIVER ROAD, WHICH BECOMES ORPEN ROAD, DROP-OFF ONLY BEFORE TOKAI ROAD, CONTINUE AROUND TRAFFIC CIRCLE OP.8246991. (2) NDYAMBOTI TALABANA LUCAS TL ID NO 4904205374084. (3) DISTRICT: WYNBERG. POSTAL ADDRESS: P O BOX 68, STEENBERG, 7947 C/O CONSTANTIA - WYNBERG TAXI ASSO 207 TALAIN BUILDING, MAYNARD ROAD, WYNBERG, 7800. (4) NEW APPLICATION. (5) 1 X 14 PASSENGERS. (6) THE CONVEYANCE OF TAXI PASSENGERS. (7) AUTHORITY: 19.WYNBERG - CONSTANTIA _____ FROM TAXI RANK IN STATION ROAD WYNBERG, INTO MAYNARD ROAD, LEFT INTO MAIN ROAD, RIGHT INTO CONSTANTIA ROAD, RIGHT INTO ALPHEN ROAD, LEFT INTO BROMMERSVLEI ROAD, LEFT INTO MAIN ROAD INTO CONSTANTIA AND RETURN ALONG THE SAME ROUTE.

563.WYNBERG - CONSTANTIA

FROM TAXI RANK AT WYNBERG RAILWAY STATION WYNBERG, INTO STATION ROAD, TNTO MAYNARD ROAD, LEFT INTO MAIN ROAD, RIGHT INTO DESSIE ROAD, INTO GABRIEL ROAD, RIGHT INTO DOORDRIFT ROAD, INTO SPAANSCHEMAT RIVER ROAD, LEFT INTO KENDAL ROAD, RIGHT INTO EDISON ROAD, INTO HUXLEY ROAD, RIGHT INTO LADIES MILE ROAD, LEFT INTO SPAANSCHEMAT RIVER ROAD CONSTANTIA AND RETURN AS FOLLOWS: RIGHT INTO NOVA CONSTANTIA ROAD, INTO NOVA KLEIN, INTO CRAFT ROAD, INTO PAGGELSVLEI ROAD, INTO CONSTANTIA MAIN ROAD TO CONSTANTIA NECK, INTO CONSTANTIA MAIN ROAD TO WYNBERG RAILWAY STATION WYNBERG SUBJECT TO THE CONDITION THAT NO PASSENGERS ARE PICKED UP AT CONSTANTIA NECK AND THAT VEHICLES MAY NOT ENTER CONSTANTIA VILLAGE 295.WYNBERG - RETREAT _____ FROM TAXI RANK AT WYNBERG RAILWAY STATION, INTO MAYNARD ROAD, LEFT INTO MAIN ROAD, STRAIGHT DOWN MAIN ROAD, LEFT INTO ZWAANS ROAD, LEFT INTO RETREAT RAILWAY STATION AND RETURN ALONG THE SAME ROUTE SUBJECT TO THE CONDITION THAT ON THE FORWARD JOURNEY NO PASSENGERS WILL BE PICKED UP AFTER LEAVING WYNBERG AND FURTHER THAT THE PASSENGERS ARE ONLY DROPPED OFF AT RETREAT RAILWAY STATION. H70.WYNBERG - CONSTANTIA: SWEETVALLEY _____ FROM STATION ROAD WYNBERG TAXI RANK, LEFT INTO MAYNARD ROAD, RIGHT INTO DESSIE ROAD, LEFT INTO GABRIEL ROAD, RIGHT INTO DOORDRIFT ROAD, LEFT INTO VAN RHYN ROAD, LEFT INTO WALLOON ROAD, LEFT INTO KENDAL ROAD, RIGHT INTO EDISON DRIVE, RIGHT INTO HUXLEY DRIVE, LEFT INTO LADIES MILE AND AT TRAFFIC CIRCLE PROCEED LEFT INTO FIRGROVE ROAD AND DROP-OFF, THEN PROCEED ON FIRGROVE STRAIGHT INTO HEERENGRACHT ROAD, RIGHT INTO LADIES MILE AND DROP-OFF ONLY, THEN PROCEED LEFT 0INTO FIRGROVE ROAD AT TRAFFIC CIRCLE, LEFT INTO SPAANSCHEMAT RIVER ROAD, WHICH BECOMES ORPEN ROAD, DROP-OFF ONLY BEFORE TOKAI ROAD, CONTINUE AROUND TRAFFIC CIRCLE OP.8246992. (2) BATYI ZAKELE Z ID NO 5011145461085. (3) DISTRICT: WYNBERG. POSTAL ADDRESS: 214 MANYA STREET, NEW CROSS ROADS, NYANGA, 7750 C/O CONSTANTIA - WYNBERG TAXI ASSO 207 TALAIN BUILDING, MAYNARD ROAD, WYNBERG, 7800. (4) NEW APPLICATION. (5) 1 X 14 PASSENGERS. (6) THE CONVEYANCE OF TAXI PASSENGERS. (7) AUTHORITY: 19.WYNBERG - CONSTANTIA _____ FROM TAXI RANK IN STATION ROAD WYNBERG, INTO MAYNARD ROAD, LEFT INTO MAIN ROAD, RIGHT INTO CONSTANTIA ROAD, RIGHT INTO ALPHEN ROAD, LEFT INTO BROMMERSVLEI ROAD, LEFT INTO MAIN ROAD INTO CONSTANTIA AND RETURN ALONG THE SAME ROUTE. 563.WYNBERG - CONSTANTIA _____ FROM TAXI RANK AT WYNBERG RAILWAY STATION WYNBERG, INTO STATION ROAD, TNTO MAYNARD ROAD, LEFT INTO MAIN ROAD, RIGHT INTO DESSIE ROAD, INTO GABRIEL ROAD, RIGHT INTO DOORDRIFT ROAD, INTO SPAANSCHEMAT RIVER ROAD, LEFT INTO KENDAL ROAD, RIGHT INTO EDISON ROAD, INTO HUXLEY ROAD, RIGHT INTO LADIES MILE ROAD, LEFT INTO SPAANSCHEMAT RIVER ROAD CONSTANTIA AND RETURN AS

FOLLOWS: RIGHT INTO NOVA CONSTANTIA ROAD, INTO NOVA KLEIN, INTO CRAFT ROAD, INTO PAGGELSVLEI ROAD, INTO CONSTANTIA MAIN ROAD TO CONSTANTIA NECK, INTO CONSTANTIA MAIN ROAD TO WYNBERG RAILWAY STATION WYNBERG SUBJECT TO THE CONDITION THAT NO PASSENGERS ARE PICKED UP AT CONSTANTIA NECK AND THAT VEHICLES MAY NOT ENTER CONSTANTIA VILLAGE 295.WYNBERG - RETREAT _____ FROM TAXI RANK AT WYNBERG RAILWAY STATION, INTO MAYNARD ROAD, LEFT INTO MAIN ROAD, STRAIGHT DOWN MAIN ROAD, LEFT INTO ZWAANS ROAD, LEFT INTO RETREAT RAILWAY STATION AND RETURN ALONG THE SAME ROUTE SUBJECT TO THE CONDITION THAT ON THE FORWARD JOURNEY NO PASSENGERS WILL BE PICKED UP AFTER LEAVING WYNBERG AND FURTHER THAT THE PASSENGERS ARE ONLY DROPPED OFF AT RETREAT RAILWAY STATION. H70.WYNBERG - CONSTANTIA: SWEETVALLEY FROM STATION ROAD WYNBERG TAXI RANK, LEFT INTO MAYNARD ROAD, RIGHT INTO DESSIE ROAD, LEFT INTO GABRIEL ROAD, RIGHT INTO DOORDRIFT ROAD, LEFT INTO VAN RHYN ROAD, LEFT INTO WALLOON ROAD, LEFT INTO KENDAL ROAD, RIGHT INTO EDISON DRIVE, RIGHT INTO HUXLEY DRIVE, LEFT INTO LADIES MILE AND AT TRAFFIC CIRCLE PROCEED LEFT INTO FIRGROVE ROAD AND DROP-OFF, THEN PROCEED ON FIRGROVE STRAIGHT INTO HEERENGRACHT ROAD, RIGHT INTO LADIES MILE AND DROP-OFF ONLY, THEN PROCEED LEFT 0INTO FIRGROVE ROAD AT TRAFFIC CIRCLE, LEFT INTO SPAANSCHEMAT RIVER ROAD, WHICH BECOMES ORPEN ROAD, DROP-OFF ONLY BEFORE TOKAI ROAD, CONTINUE AROUND TRAFFIC CIRCLE OP.8246993. (2) MTHI THEMBELANI WILSON W ID NO 5603036030084. (3) DISTRICT: WYNBERG. POSTAL ADDRESS: 9 CLARE ROAD, WYNBERG, 7800 C/O CONSTANTIA - WYNBERG TAXI ASSO 207 TALAIN BUILDING, MAYNARD ROAD, WYNBERG, 7800. (4) NEW APPLICATION. (5) 1 X 14 PASSENGERS. (6) THE CONVEYANCE OF TAXI PASSENGERS. (7) AUTHORITY: 19.WYNBERG - CONSTANTIA ------FROM TAXI RANK IN STATION ROAD WYNBERG, INTO MAYNARD ROAD, LEFT INTO MAIN ROAD, RIGHT INTO CONSTANTIA ROAD, RIGHT INTO ALPHEN ROAD, LEFT INTO BROMMERSVLEI ROAD, LEFT INTO MAIN ROAD INTO CONSTANTIA AND RETURN ALONG THE SAME ROUTE. 563.WYNBERG - CONSTANTIA FROM TAXI RANK AT WYNBERG RAILWAY STATION WYNBERG, INTO STATION ROAD, INTO MAYNARD ROAD, LEFT INTO MAIN ROAD, RIGHT INTO DESSIE ROAD, INTO GABRIEL ROAD, RIGHT INTO DOORDRIFT ROAD, INTO SPAANSCHEMAT RIVER ROAD, LEFT INTO KENDAL ROAD, RIGHT INTO EDISON ROAD, INTO HUXLEY ROAD, RIGHT INTO LADIES MILE ROAD, LEFT INTO SPAANSCHEMAT RIVER ROAD CONSTANTIA AND RETURN AS FOLLOWS: RIGHT INTO NOVA CONSTANTIA ROAD, INTO NOVA KLEIN, INTO CRAFT ROAD. INTO PAGGELSVLEI ROAD, INTO CONSTANTIA MAIN ROAD TO CONSTANTIA NECK, INTO CONSTANTIA MAIN ROAD TO WYNBERG RAILWAY STATION WYNBERG SUBJECT TO THE CONDITION THAT NO PASSENGERS ARE PICKED UP AT CONSTANTIA NECK AND THAT VEHICLES MAY NOT ENTER CONSTANTIA VILLAGE 295.WYNBERG - RETREAT _____

FROM TAXI RANK AT WYNBERG RAILWAY STATION, INTO MAYNARD ROAD, LEFT INTO

MAIN ROAD, STRAIGHT DOWN MAIN ROAD, LEFT INTO ZWAANS ROAD, LEFT INTO RETREAT RAILWAY STATION AND RETURN ALONG THE SAME ROUTE SUBJECT TO THE CONDITION THAT ON THE FORWARD JOURNEY NO PASSENGERS WILL BE PICKED UP AFTER LEAVING WYNBERG AND FURTHER THAT THE PASSENGERS ARE ONLY DROPPED OFF AT RETREAT RAILWAY STATION. H70.WYNBERG - CONSTANTIA: SWEETVALLEY _____ _____ FROM STATION ROAD WYNBERG TAXI RANK, LEFT INTO MAYNARD ROAD, RIGHT INTO DESSIE ROAD, LEFT INTO GABRIEL ROAD, RIGHT INTO DOORDRIFT ROAD, LEFT INTO VAN RHYN ROAD, LEFT INTO WALLOON ROAD, LEFT INTO KENDAL ROAD, RIGHT INTO EDISON DRIVE, RIGHT INTO HUXLEY DRIVE, LEFT INTO LADIES MILE AND AT TRAFFIC CIRCLE PROCEED LEFT INTO FIRGROVE ROAD AND DROP-OFF, THEN PROCEED ON FIRGROVE STRAIGHT INTO HEERENGRACHT ROAD, RIGHT INTO LADIES MILE AND DROP-OFF ONLY, THEN PROCEED LEFT 0INTO FIRGROVE ROAD AT TRAFFIC CIRCLE, LEFT INTO SPAANSCHEMAT RIVER ROAD, WHICH BECOMES ORPEN ROAD, DROP-OFF ONLY. BEFORE TOKAI ROAD, CONTINUE AROUND TRAFFIC CIRCLE OP.8246994. (2) MTHI THEMBELANI WILSON W ID NO 5603036030084. (3) DISTRICT: WYNBERG. POSTAL ADDRESS: 9 CLARE ROAD, WYNBERG, 7800 C/O CONSTANTIA - WYNBERG TAXI ASSO 207 TALAIN BUILDING, MAYNARD ROAD, WYNBERG, 7800. (4) NEW APPLICATION. (5) 1 X 14 PASSENGERS. (6) THE CONVEYANCE OF TAXI PASSENGERS. (7) AUTHORITY: 19.WYNBERG - CONSTANTIA _____ FROM TAXI RANK IN STATION ROAD WYNBERG, INTO MAYNARD ROAD, LEFT INTO MAIN ROAD, RIGHT INTO CONSTANTIA ROAD, RIGHT INTO ALPHEN ROAD, LEFT INTO BROMMERSVLEI ROAD, LEFT INTO MAIN ROAD INTO CONSTANTIA AND RETURN ALONG THE SAME ROUTE. 563.WYNBERG - CONSTANTIA _____ FROM TAXI RANK AT WYNBERG RAILWAY STATION WYNBERG, INTO STATION ROAD, INTO MAYNARD ROAD, LEFT INTO MAIN ROAD, RIGHT INTO DESSIE ROAD, INTO GABRIEL ROAD, RIGHT INTO DOORDRIFT ROAD, INTO SPAANSCHEMAT RIVER ROAD, LEFT INTO KENDAL ROAD, RIGHT INTO EDISON ROAD, INTO HUXLEY ROAD, RIGHT INTO LADIES MILE ROAD, LEFT INTO SPAANSCHEMAT RIVER ROAD CONSTANTIA AND RETURN AS FOLLOWS: RIGHT INTO NOVA CONSTANTIA ROAD, INTO NOVA KLEIN, INTO CRAFT ROAD, INTO PAGGELSVLEI ROAD, INTO CONSTANTIA MAIN ROAD TO CONSTANTIA NECK, INTO CONSTANTIA MAIN ROAD TO WYNBERG RAILWAY STATION WYNBERG SUBJECT TO THE CONDITION THAT NO PASSENGERS ARE PICKED UP AT CONSTANTIA NECK AND THAT VEHICLES MAY NOT ENTER CONSTANTIA VILLAGE 295.WYNBERG - RETREAT _____ FROM TAXI RANK AT WYNBERG RAILWAY STATION, INTO MAYNARD ROAD, LEFT INTO MAIN ROAD, STRAIGHT DOWN MAIN ROAD, LEFT INTO ZWAANS ROAD, LEFT INTO RETREAT RAILWAY STATION AND RETURN ALONG THE SAME ROUTE SUBJECT TO THE CONDITION THAT ON THE FORWARD JOURNEY NO PASSENGERS WILL BE PICKED UP AFTER LEAVING WYNBERG AND FURTHER THAT THE PASSENGERS ARE ONLY DROPPED OFF AT RETREAT RAILWAY STATION. H70.WYNBERG - CONSTANTIA: SWEETVALLEY _____ FROM STATION ROAD WYNBERG TAXI RANK, LEFT INTO MAYNARD ROAD, RIGHT INTO

DESSIE ROAD, LEFT INTO GABRIEL ROAD, RIGHT INTO DOORDRIFT ROAD, LEFT INTO VAN RHYN ROAD, LEFT INTO WALLOON ROAD, LEFT INTO KENDAL ROAD, RIGHT INTO EDISON DRIVE, RIGHT INTO HUXLEY DRIVE, LEFT INTO LADIES MILE AND AT TRAFFIC CIRCLE PROCEED LEFT INTO FIRGROVE ROAD AND DROP-OFF, THEN PROCEED ON FIRGROVE STRAIGHT INTO HEERENGRACHT ROAD, RIGHT INTO LADIES MILE AND DROP-OFF ONLY, THEN PROCEED LEFT 0INTO FIRGROVE ROAD AT TRAFFIC CIRCLE, LEFT INTO SPAANSCHEMAT RIVER ROAD, WHICH BECOMES ORPEN ROAD, DROP-OFF ONLY BEFORE TOKAI ROAD, CONTINUE AROUND TRAFFIC CIRCLE OP.8246995. (2) XABA PHAKAMANI P ID NO 5702025240082. (3) DISTRICT: WYNBERG. POSTAL ADDRESS: P O BOX 26736, HOUT BAY, 7800 C/O CONSTANTIA -WYNBERG TAXI ASSO 207 TALAIN BUILDING, MAYNARD ROAD, WYNBERG, 7800. (4) NEW APPLICATION. (5) 1 X 14 PASSENGERS. (6) THE CONVEYANCE OF TAXI PASSENGERS. (7) AUTHORITY: 19.WYNBERG - CONSTANTIA _____ FROM TAXI RANK IN STATION ROAD WYNBERG, INTO MAYNARD ROAD, LEFT INTO MAIN ROAD, RIGHT INTO CONSTANTIA ROAD, RIGHT INTO ALPHEN ROAD, LEFT INTO BROMMERSVLEI ROAD, LEFT INTO MAIN ROAD INTO CONSTANTIA AND RETURN ALONG THE SAME ROUTE. 563.WYNBERG - CONSTANTIA _____ FROM TAXI RANK AT WYNBERG RAILWAY STATION WYNBERG, INTO STATION ROAD, TNTO MAYNARD ROAD, LEFT INTO MAIN ROAD, RIGHT INTO DESSIE ROAD, INTO GABRIEL ROAD, RIGHT INTO DOORDRIFT ROAD, INTO SPAANSCHEMAT RIVER ROAD, LEFT INTO KENDAL ROAD, RIGHT INTO EDISON ROAD, INTO HUXLEY ROAD, RIGHT INTO LADIES MILE ROAD, LEFT INTO SPAANSCHEMAT RIVER ROAD CONSTANTIA AND RETURN AS FOLLOWS: RIGHT INTO NOVA CONSTANTIA ROAD, INTO NOVA KLEIN, INTO CRAFT ROAD, INTO PAGGELSVLEI ROAD, INTO CONSTANTIA MAIN ROAD TO CONSTANTIA NECK, INTO CONSTANTIA MAIN ROAD TO WYNBERG RAILWAY STATION WYNBERG SUBJECT TO THE CONDITION THAT NO PASSENGERS ARE PICKED UP AT CONSTANTIA NECK AND THAT VEHICLES MAY NOT ENTER CONSTANTIA VILLAGE 295.WYNBERG - RETREAT _____ FROM TAXI RANK AT WYNBERG RAILWAY STATION, INTO MAYNARD ROAD, LEFT INTO MAIN ROAD, STRAIGHT DOWN MAIN ROAD, LEFT INTO ZWAANS ROAD, LEFT INTO RETREAT RAILWAY STATION AND RETURN ALONG THE SAME ROUTE SUBJECT TO THE CONDITION THAT ON THE FORWARD JOURNEY NO PASSENGERS WILL BE PICKED UP AFTER LEAVING WYNBERG AND FURTHER THAT THE PASSENGERS ARE ONLY DROPPED OFF AT RETREAT RAILWAY STATION. H70.WYNBERG - CONSTANTIA: SWEETVALLEY _____ FROM STATION ROAD WYNBERG TAXI RANK, LEFT INTO MAYNARD ROAD, RIGHT INTO DESSIE ROAD, LEFT INTO GABRIEL ROAD, RIGHT INTO DOORDRIFT ROAD, LEFT INTO VAN RHYN ROAD, LEFT INTO WALLOON ROAD, LEFT INTO KENDAL ROAD, RIGHT INTO EDISON DRIVE, RIGHT INTO HUXLEY DRIVE, LEFT INTO LADIES MILE AND AT TRAFFIC CIRCLE PROCEED LEFT INTO FIRGROVE ROAD AND DROP-OFF, THEN PROCEED ON FIRGROVE STRAIGHT INTO HEERENGRACHT ROAD, RIGHT INTO LADIES MILE AND DROP-OFF ONLY, THEN PROCEED LEFT 0INTO FIRGROVE ROAD AT TRAFFIC CIRCLE, LEFT INTO SPAANSCHEMAT RIVER ROAD, WHICH BECOMES ORPEN ROAD, DROP-OFF ONLY

BEFORE TOKAI ROAD, CONTINUE AROUND TRAFFIC CIRCLE .

OP.8246997. (2) LEBAZI FRANS F ID NO 5706185763080. (3) DISTRICT: WYNBERG. POSTAL ADDRESS: 7 POPLAR AVENUE, WESTLAKE, 7800 C/O CONSTANTIA -WYNBERG TAXI ASSO 207 TALAIN BUILDING, MAYNARD ROAD, WYNBERG, 7800. (4) NEW APPLICATION. (5) 1 X 14 PASSENGERS. (6) THE CONVEYANCE OF TAXI PASSENGERS. (7) AUTHORITY: 19.WYNBERG - CONSTANTIA ------FROM TAXI RANK IN STATION ROAD WYNBERG, INTO MAYNARD ROAD, LEFT INTO MAIN ROAD, RIGHT INTO CONSTANTIA ROAD, RIGHT INTO ALPHEN ROAD, LEFT INTO BROMMERSVLEI ROAD, LEFT INTO MAIN ROAD INTO CONSTANTIA AND RETURN ALONG THE SAME ROUTE. 563.WYNBERG - CONSTANTIA ------FROM TAXI RANK AT WYNBERG RAILWAY STATION WYNBERG, INTO STATION ROAD, TNTO MAYNARD ROAD, LEFT INTO MAIN ROAD, RIGHT INTO DESSIE ROAD, INTO GABRIEL ROAD, RIGHT INTO DOORDRIFT ROAD, INTO SPAANSCHEMAT RIVER ROAD, LEFT INTO KENDAL ROAD, RIGHT INTO EDISON ROAD, INTO HUXLEY ROAD, RIGHT INTO LADIES MILE ROAD, LEFT INTO SPAANSCHEMAT RIVER ROAD CONSTANTIA AND RETURN AS FOLLOWS: RIGHT INTO NOVA CONSTANTIA ROAD, INTO NOVA KLEIN, INTO CRAFT ROAD, INTO PAGGELSVLEI ROAD, INTO CONSTANTIA MAIN ROAD TO CONSTANTIA NECK, INTO CONSTANTIA MAIN ROAD TO WYNBERG RAILWAY STATION WYNBERG SUBJECT TO THE CONDITION THAT NO PASSENGERS ARE PICKED UP AT CONSTANTIA NECK AND THAT VEHICLES MAY NOT ENTER CONSTANTIA VILLAGE 295.WYNBERG - RETREAT _____ FROM TAXI RANK AT WYNBERG RAILWAY STATION, INTO MAYNARD ROAD, LEFT INTO MAIN ROAD, STRAIGHT DOWN MAIN ROAD, LEFT INTO ZWAANS ROAD, LEFT INTO RETREAT RAILWAY STATION AND RETURN ALONG THE SAME ROUTE SUBJECT TO THE CONDITION THAT ON THE FORWARD JOURNEY NO PASSENGERS WILL BE PICKED UP AFTER LEAVING WYNBERG AND FURTHER THAT THE PASSENGERS ARE ONLY DROPPED OFF AT RETREAT RAILWAY STATION. H70.WYNBERG - CONSTANTIA: SWEETVALLEY _____ FROM STATION ROAD WYNBERG TAXI RANK, LEFT INTO MAYNARD ROAD, RIGHT INTO DESSIE ROAD, LEFT INTO GABRIEL ROAD, RIGHT INTO DOORDRIFT ROAD, LEFT INTO VAN RHYN ROAD, LEFT INTO WALLOON ROAD, LEFT INTO KENDAL ROAD, RIGHT INTO EDISON DRIVE, RIGHT INTO HUXLEY DRIVE, LEFT INTO LADIES MILE AND AT TRAFFIC CIRCLE PROCEED LEFT INTO FIRGROVE ROAD AND DROP-OFF, THEN PROCEED ON FIRGROVE STRAIGHT INTO HEERENGRACHT ROAD, RIGHT INTO LADIES MILE AND DROP-OFF ONLY, THEN PROCEED LEFT 0INTO FIRGROVE ROAD AT TRAFFIC CIRCLE, LEFT INTO SPAANSCHEMAT RIVER ROAD, WHICH BECOMES ORPEN ROAD, DROP-OFF ONLY BEFORE TOKAI ROAD, CONTINUE AROUND TRAFFIC CIRCLE OP.8246998. (2) NCAPAYI ANDERSON SIHALALA A ID NO 5709285734084. (3) DISTRICT: WYNBERG. POSTAL ADDRESS: NY61 ROOM 100, GUGULETU, 7750 C/O CONSTANTIA - WYNBERG TAXI ASSO 207 TALAIN BUILDING, MAYNARD ROAD, WYNBERG, 7800. (4) NEW APPLICATION. (5) 1 X 14 PASSENGERS. (6) THE CONVEYANCE OF TAXI PASSENGERS. (7) AUTHORITY: 19.WYNBERG - CONSTANTIA

FROM TAXI RANK IN STATION ROAD WYNBERG, INTO MAYNARD ROAD, LEFT INTO MAIN ROAD, RIGHT INTO CONSTANTIA ROAD, RIGHT INTO ALPHEN ROAD, LEFT INTO BROMMERSVLEI ROAD, LEFT INTO MAIN ROAD INTO CONSTANTIA AND RETURN ALONG THE SAME ROUTE. 563.WYNBERG - CONSTANTIA _____ FROM TAXI RANK AT WYNBERG RAILWAY STATION WYNBERG, INTO STATION ROAD, INTO MAYNARD ROAD, LEFT INTO MAIN ROAD, RIGHT INTO DESSIE ROAD, INTO GABRIEL ROAD, RIGHT INTO DOORDRIFT ROAD, INTO SPAANSCHEMAT RIVER ROAD, LEFT INTO KENDAL ROAD, RIGHT INTO EDISON ROAD, INTO HUXLEY ROAD, RIGHT INTO LADIES MILE ROAD, LEFT INTO SPAANSCHEMAT RIVER ROAD CONSTANTIA AND RETURN AS FOLLOWS: RIGHT INTO NOVA CONSTANTIA ROAD, INTO NOVA KLEIN, INTO CRAFT ROAD, INTO PAGGELSVLEI ROAD, INTO CONSTANTIA MAIN ROAD TO CONSTANTIA NECK, INTO CONSTANTIA MAIN ROAD TO WYNBERG RAILWAY STATION WYNBERG SUBJECT TO THE CONDITION THAT NO PASSENGERS ARE PICKED UP AT CONSTANTIA NECK AND THAT VEHICLES MAY NOT ENTER CONSTANTIA VILLAGE 295.WYNBERG - RETREAT _____ FROM TAXI RANK AT WYNBERG RAILWAY STATION, INTO MAYNARD ROAD, LEFT INTO MAIN ROAD, STRAIGHT DOWN MAIN ROAD, LEFT INTO ZWAANS ROAD, LEFT INTO RETREAT RAILWAY STATION AND RETURN ALONG THE SAME ROUTE SUBJECT TO THE CONDITION THAT ON THE FORWARD JOURNEY NO PASSENGERS WILL BE PICKED UP AFTER LEAVING WYNBERG AND FURTHER THAT THE PASSENGERS ARE ONLY DROPPED OFF AT RETREAT RAILWAY STATION. H70.WYNBERG - CONSTANTIA: SWEETVALLEY _____ FROM STATION ROAD WYNBERG TAXI RANK, LEFT INTO MAYNARD ROAD, RIGHT INTO DESSIE ROAD, LEFT INTO GABRIEL ROAD, RIGHT INTO DOORDRIFT ROAD, LEFT INTO VAN RHYN ROAD, LEFT INTO WALLOON ROAD, LEFT INTO KENDAL ROAD, RIGHT INTO EDISON DRIVE, RIGHT INTO HUXLEY DRIVE, LEFT INTO LADIES MILE AND AT TRAFFIC CIRCLE PROCEED LEFT INTO FIRGROVE ROAD AND DROP-OFF, THEN PROCEED ON FIRGROVE STRAIGHT INTO HEERENGRACHT ROAD, RIGHT INTO LADIES MILE AND DROP-OFF ONLY, THEN PROCEED LEFT 0INTO FIRGROVE ROAD AT TRAFFIC CIRCLE, LEFT INTO SPAANSCHEMAT RIVER ROAD, WHICH BECOMES ORPEN ROAD, DROP-OFF ONLY BEFORE TOKAI ROAD, CONTINUE AROUND TRAFFIC CIRCLE OP.8247001. (2) NCAPAYI ANDERSON SIHALALA A ID NO 5709285734084. (3) DISTRICT: WYNBERG. POSTAL ADDRESS: NY61 ROOM 100, GUGULETU, 7750 C/O CONSTANTIA - WYNBERG TAXI ASSO 207 TALAIN BUILDING, MAYNARD ROAD, WYNBERG, 7800. (4) NEW APPLICATION. (5) 1 X 14 PASSENGERS. (6) THE CONVEYANCE OF TAXI PASSENGERS. (7) AUTHORITY: 19.WYNBERG - CONSTANTIA _____ FROM TAXI RANK IN STATION ROAD WYNBERG, INTO MAYNARD ROAD, LEFT INTO MAIN ROAD, RIGHT INTO CONSTANTIA ROAD, RIGHT INTO ALPHEN ROAD, LEFT INTO BROMMERSVLEI ROAD, LEFT INTO MAIN ROAD INTO CONSTANTIA AND RETURN ALONG THE SAME ROUTE. 563.WYNBERG - CONSTANTIA _____ FROM TAXI RANK AT WYNBERG RAILWAY STATION WYNBERG, INTO STATION ROAD, INTO

MAYNARD ROAD, LEFT INTO MAIN ROAD, RIGHT INTO DESSIE ROAD, INTO GABRIEL ROAD, RIGHT INTO DOORDRIFT ROAD, INTO SPAANSCHEMAT RIVER ROAD, LEFT INTO KENDAL ROAD, RIGHT INTO EDISON ROAD, INTO HUXLEY ROAD, RIGHT INTO LADIES MILE ROAD, LEFT INTO SPAANSCHEMAT RIVER ROAD CONSTANTIA AND RETURN AS FOLLOWS: RIGHT INTO NOVA CONSTANTIA ROAD, INTO NOVA KLEIN, INTO CRAFT ROAD,

INTO PAGGELSVLEI ROAD, INTO CONSTANTIA MAIN ROAD TO CONSTANTIA NECK, INTO CONSTANTIA MAIN ROAD TO WYNBERG RAILWAY STATION WYNBERG SUBJECT TO THE CONDITION THAT NO PASSENGERS ARE PICKED UP AT CONSTANTIA NECK AND THAT VEHICLES MAY NOT ENTER CONSTANTIA VILLAGE

295.WYNBERG - RETREAT

FROM TAXI RANK AT WYNBERG RAILWAY STATION, INTO MAYNARD ROAD, LEFT INTO MAIN ROAD, STRAIGHT DOWN MAIN ROAD, LEFT INTO ZWAANS ROAD, LEFT INTO RETREAT RAILWAY STATION AND RETURN ALONG THE SAME ROUTE SUBJECT TO THE CONDITION THAT ON THE FORWARD JOURNEY NO PASSENGERS WILL BE PICKED UP AFTER

LEAVING WYNBERG AND FURTHER THAT THE PASSENGERS ARE ONLY DROPPED OFF AT RETREAT RAILWAY STATION.

H70.WYNBERG - CONSTANTIA: SWEETVALLEY

FROM STATION ROAD WYNBERG TAXI RANK, LEFT INTO MAYNARD ROAD, RIGHT INTO DESSIE ROAD, LEFT INTO GABRIEL ROAD, RIGHT INTO DOORDRIFT ROAD, LEFT INTO VAN RHYN ROAD, LEFT INTO WALLOON ROAD, LEFT INTO KENDAL ROAD, RIGHT INTO EDISON DRIVE, RIGHT INTO HUXLEY DRIVE, LEFT INTO LADIES MILE AND AT TRAFFIC

CIRCLE PROCEED LEFT INTO FIRGROVE ROAD AND DROP-OFF, THEN PROCEED ON FIRGROVE STRAIGHT INTO HEERENGRACHT ROAD, RIGHT INTO LADIES MILE AND DROP-OFF ONLY, THEN PROCEED LEFT 0INTO FIRGROVE ROAD AT TRAFFIC CIRCLE, LEFT INTO SPAANSCHEMAT RIVER ROAD, WHICH BECOMES ORPEN ROAD, DROP-OFF ONLY

BEFORE TOKAI ROAD, CONTINUE AROUND TRAFFIC CIRCLE

OP.8247005. (2) NCAPAYI ZOLANI FRIEND ZF ID NO 5906085800087. (3) DISTRICT: WYNBERG. POSTAL ADDRESS: 48 LYNK WAY, WESTLAKE, TOKAI, 7975 C/O CONSTANTIA - WYNBERG TAXI ASSO 207 TALAIN BUILDING, MAYNARD ROAD, WYNBERG, 7800. (4) NEW APPLICATION. (5) 1 X 14 PASSENGERS. (6) THE CONVEYANCE OF TAXI PASSENGERS. (7) AUTHORITY:

19.WYNBERG - CONSTANTIA

FROM TAXI RANK IN STATION ROAD WYNBERG, INTO MAYNARD ROAD, LEFT INTO MAIN ROAD, RIGHT INTO CONSTANTIA ROAD, RIGHT INTO ALPHEN ROAD, LEFT INTO BROMMERSVLEI ROAD, LEFT INTO MAIN ROAD INTO CONSTANTIA AND RETURN ALONG THE

SAME ROUTE.

563.WYNBERG - CONSTANTIA

FROM TAXI RANK AT WYNBERG RAILWAY STATION WYNBERG, INTO STATION ROAD, INTO

MAYNARD ROAD, LEFT INTO MAIN ROAD, RIGHT INTO DESSIE ROAD, INTO GABRIEL ROAD, RIGHT INTO DOORDRIFT ROAD, INTO SPAANSCHEMAT RIVER ROAD, LEFT INTO KENDAL ROAD, RIGHT INTO EDISON ROAD, INTO HUXLEY ROAD, RIGHT INTO LADIES MILE ROAD, LEFT INTO SPAANSCHEMAT RIVER ROAD CONSTANTIA AND RETURN AS FOLLOWS: RIGHT INTO NOVA CONSTANTIA ROAD, INTO NOVA KLEIN, INTO CRAFT ROAD,

INTO PAGGELSVLEI ROAD, INTO CONSTANTIA MAIN ROAD TO CONSTANTIA NECK, INTO CONSTANTIA MAIN ROAD TO WYNBERG RAILWAY STATION WYNBERG SUBJECT TO THE CONDITION THAT NO PASSENGERS ARE PICKED UP AT CONSTANTIA NECK AND THAT

VEHICLES MAY NOT ENTER CONSTANTIA VILLAGE 295.WYNBERG - RETREAT

FROM TAXI RANK AT WYNBERG RAILWAY STATION, INTO MAYNARD ROAD, LEFT INTO MAIN ROAD, STRAIGHT DOWN MAIN ROAD, LEFT INTO ZWAANS ROAD, LEFT INTO RETREAT RAILWAY STATION AND RETURN ALONG THE SAME ROUTE SUBJECT TO THE CONDITION THAT ON THE FORWARD JOURNEY NO PASSENGERS WILL BE PICKED UP AFTER LEAVING WYNBERG AND FURTHER THAT THE PASSENGERS ARE ONLY DROPPED OFF AT RETREAT RAILWAY STATION. H70.WYNBERG - CONSTANTIA: SWEETVALLEY _____ FROM STATION ROAD WYNBERG TAXI RANK, LEFT INTO MAYNARD ROAD, RIGHT INTO DESSIE ROAD, LEFT INTO GABRIEL ROAD, RIGHT INTO DOORDRIFT ROAD, LEFT INTO VAN RHYN ROAD, LEFT INTO WALLOON ROAD, LEFT INTO KENDAL ROAD, RIGHT INTO EDISON DRIVE, RIGHT INTO HUXLEY DRIVE, LEFT INTO LADIES MILE AND AT TRAFFIC CIRCLE PROCEED LEFT INTO FIRGROVE ROAD AND DROP-OFF, THEN PROCEED ON FIRGROVE STRAIGHT INTO HEERENGRACHT ROAD, RIGHT INTO LADIES MILE AND DROP-OFF ONLY, THEN PROCEED LEFT 0INTO FIRGROVE ROAD AT TRAFFIC CIRCLE, LEFT INTO SPAANSCHEMAT RIVER ROAD, WHICH BECOMES ORPEN ROAD, DROP-OFF ONLY BEFORE TOKAI ROAD, CONTINUE AROUND TRAFFIC CIRCLE . OP.8247012. (2) MAGQAZA MPHANGELI CHRISTOPHER MC ID NO 6301045767080. (3) DISTRICT: WYNBERG. POSTAL ADDRESS: DYOSI STREET, 297 LUSAKA, NYANGA, 7750 C/O CONSTANTIA - WYNBERG TAXI ASSO 207 TALAIN BUILDING, MAYNARD ROAD, WYNBERG, 7800. (4) NEW APPLICATION. (5) 1 X 14 PASSENGERS. (6) THE CONVEYANCE OF TAXI PASSENGERS. (7) AUTHORITY: 19.WYNBERG - CONSTANTIA FROM TAXI RANK IN STATION ROAD WYNBERG, INTO MAYNARD ROAD, LEFT INTO MAIN ROAD, RIGHT INTO CONSTANTIA ROAD, RIGHT INTO ALPHEN ROAD, LEFT INTO BROMMERSVLEI ROAD, LEFT INTO MAIN ROAD INTO CONSTANTIA AND RETURN ALONG THE SAME ROUTE. 563.WYNBERG - CONSTANTIA _____ FROM TAXI RANK AT WYNBERG RAILWAY STATION WYNBERG, INTO STATION ROAD, TNTO MAYNARD ROAD, LEFT INTO MAIN ROAD, RIGHT INTO DESSIE ROAD, INTO GABRIEL ROAD, RIGHT INTO DOORDRIFT ROAD, INTO SPAANSCHEMAT RIVER ROAD, LEFT INTO KENDAL ROAD, RIGHT INTO EDISON ROAD, INTO HUXLEY ROAD, RIGHT INTO LADIES MILE ROAD, LEFT INTO SPAANSCHEMAT RIVER ROAD CONSTANTIA AND RETURN AS FOLLOWS: RIGHT INTO NOVA CONSTANTIA ROAD, INTO NOVA KLEIN, INTO CRAFT ROAD, INTO PAGGELSVLEI ROAD, INTO CONSTANTIA MAIN ROAD TO CONSTANTIA NECK, INTO CONSTANTIA MAIN ROAD TO WYNBERG RAILWAY STATION WYNBERG SUBJECT TO THE CONDITION THAT NO PASSENGERS ARE PICKED UP AT CONSTANTIA NECK AND THAT VEHICLES MAY NOT ENTER CONSTANTIA VILLAGE 295.WYNBERG - RETREAT FROM TAXI RANK AT WYNBERG RAILWAY STATION, INTO MAYNARD ROAD, LEFT INTO MAIN ROAD, STRAIGHT DOWN MAIN ROAD, LEFT INTO ZWAANS ROAD, LEFT INTO RETREAT RAILWAY STATION AND RETURN ALONG THE SAME ROUTE SUBJECT TO THE CONDITION THAT ON THE FORWARD JOURNEY NO PASSENGERS WILL BE PICKED UP

LEAVING WYNBERG AND FURTHER THAT THE PASSENGERS ARE ONLY DROPPED OFF AT

AFTER

RETREAT RAILWAY STATION. H70.WYNBERG - CONSTANTIA: SWEETVALLEY

FROM STATION ROAD WYNBERG TAXI RANK, LEFT INTO MAYNARD ROAD, RIGHT INTO DESSIE ROAD, LEFT INTO GABRIEL ROAD, RIGHT INTO DOORDRIFT ROAD, LEFT INTO VAN RHYN ROAD, LEFT INTO WALLOON ROAD, LEFT INTO KENDAL ROAD, RIGHT INTO EDISON DRIVE, RIGHT INTO HUXLEY DRIVE, LEFT INTO LADIES MILE AND AT TRAFFIC CIRCLE PROCEED LEFT INTO FIRGROVE ROAD AND DROP-OFF, THEN PROCEED ON FIRGROVE STRAIGHT INTO HEERENGRACHT ROAD, RIGHT INTO LADIES MILE AND DROP-OFF ONLY, THEN PROCEED LEFT 0INTO FIRGROVE ROAD AT TRAFFIC CIRCLE, LEFT INTO SPAANSCHEMAT RIVER ROAD, WHICH BECOMES ORPEN ROAD, DROP-OFF ONLY BEFORE TOKAI ROAD, CONTINUE AROUND TRAFFIC CIRCLE OP.8247019. (2) QWESHA LG ID NO 6510120664083. (3) DISTRICT: KUILSRIVIER. POSTAL ADDRESS: NO 317, AFRAM STREET, DELFT, 7100. (4) NEW APPLICATION. (5) 1 X 15 PASSENGERS. (6) THE CONVEYANCE OF OTHER. (7) AUTHORITY: CHARTER SERVICE FROM THE PICK UP POINT WITHIN THE RADIUS OF 50KM FROM THE PLACE OF BUSINESS WHICH IS SIUTATED AT NO 317 AFRAM STREET DELFT TO POINTS WITHIN THE REPUBLIC OF SOUTH AFRICA AND RETURN. OP.8247020. (2) MANCANE T ID NO 7406125459083. (3) DISTRICT: WYNBERG. POSTAL ADDRESS: NO 11 RONTSIYO STREET, KAYELITSHA, KHAYELITSHA, 7755. (4) NEW APPLICATION. (5) 1 X 15 PASSENGERS. (6) THE CONVEYANCE OF OTHER. (7) AUTHORITY: CHARTER SERVICE _____ FROM THE PICK UP POINT WITHIN THE RADIUS OF 50KM THE PLACE BUSINESS WHICH IS SITUATED AT NO 11 RONTSIYO STREET KHAYELITSHA TO POINTS WITHIN THE REPUBLIC OF SOUTH AFRICA AND RETURN. OP.8247022. (2) WINELANDS EXPERIENCE ID NO 200403828823. (3) DISTRICT: PAARL. POSTAL ADDRESS: PO BOX 337, FRANSCHOEK, 7690. (4) NEW APPLICATION. (5) 2 X 6 PASSENGERS. (6) THE CONVEYANCE OF OTHER. (7) AUTHORITY: CHARTER SERVICE _____ WITH A PICK UP RADIUS WITH THE WESTERN CAPE FROM PLACE OF BUSINESS 10 PLACE VENOLOM FRANSCHHOEK TO POINTS WITHIN THE WESTERN CAPE AND RETURN. OP.8247025. (2) MAGQAZA MPHANGELI CHRISTOPHER MC ID NO 6301045767080. (3) DISTRICT: WYNBERG. POSTAL ADDRESS: DYOSI STREET, 297 LUSAKA, NYANGA, 7750 C/O CONSTANTIA - WYNBERG TAXI ASSO 207 TALAIN BUILDING, MAYNARD ROAD, WYNBERG, 7800. (4) NEW APPLICATION. (5) 1 X 14 PASSENGERS. (6) THE CONVEYANCE OF TAXI PASSENGERS. (7) AUTHORITY: 19.WYNBERG - CONSTANTIA -------FROM TAXI RANK IN STATION ROAD WYNBERG, INTO MAYNARD ROAD, LEFT INTO MAIN ROAD, RIGHT INTO CONSTANTIA ROAD, RIGHT INTO ALPHEN ROAD, LEFT INTO BROMMERSVLEI ROAD, LEFT INTO MAIN ROAD INTO CONSTANTIA AND RETURN ALONG THE SAME ROUTE.

563.WYNBERG - CONSTANTIA

FROM TAXI RANK AT WYNBERG RAILWAY STATION WYNBERG, INTO STATION ROAD, INTO MAYNARD ROAD, LEFT INTO MAIN ROAD, RIGHT INTO DESSIE ROAD, INTO GABRIEL ROAD, RIGHT INTO DOORDRIFT ROAD, INTO SPAANSCHEMAT RIVER ROAD, LEFT INTO KENDAL ROAD, RIGHT INTO EDISON ROAD, INTO HUXLEY ROAD, RIGHT INTO LADIES MILE ROAD, LEFT INTO SPAANSCHEMAT RIVER ROAD CONSTANTIA AND RETURN AS FOLLOWS: RIGHT INTO NOVA CONSTANTIA ROAD, INTO NOVA KLEIN, INTO CRAFT ROAD, INTO PAGGELSVLEI ROAD, INTO CONSTANTIA MAIN ROAD TO CONSTANTIA NECK, INTO CONSTANTIA MAIN ROAD TO WYNBERG RAILWAY STATION WYNBERG SUBJECT TO THE CONDITION THAT NO PASSENGERS ARE PICKED UP AT CONSTANTIA NECK AND THAT VEHICLES MAY NOT ENTER CONSTANTIA VILLAGE 295.WYNBERG - RETREAT _____ FROM TAXI RANK AT WYNBERG RAILWAY STATION, INTO MAYNARD ROAD, LEFT INTO MAIN ROAD, STRAIGHT DOWN MAIN ROAD, LEFT INTO ZWAANS ROAD, LEFT INTO RETREAT RAILWAY STATION AND RETURN ALONG THE SAME ROUTE SUBJECT TO THE CONDITION THAT ON THE FORWARD JOURNEY NO PASSENGERS WILL BE PICKED UP AFTER LEAVING WYNBERG AND FURTHER THAT THE PASSENGERS ARE ONLY DROPPED OFF AT RETREAT RAILWAY STATION. H70.WYNBERG - CONSTANTIA: SWEETVALLEY FROM STATION ROAD WYNBERG TAXI RANK, LEFT INTO MAYNARD ROAD, RIGHT INTO DESSIE ROAD, LEFT INTO GABRIEL ROAD, RIGHT INTO DOORDRIFT ROAD, LEFT INTO VAN RHYN ROAD, LEFT INTO WALLOON ROAD, LEFT INTO KENDAL ROAD, RIGHT INTO EDISON DRIVE, RIGHT INTO HUXLEY DRIVE, LEFT INTO LADIES MILE AND AT TRAFFIC CIRCLE PROCEED LEFT INTO FIRGROVE ROAD AND DROP-OFF, THEN PROCEED ON FIRGROVE STRAIGHT INTO HEERENGRACHT ROAD, RIGHT INTO LADIES MILE AND DROP-OFF ONLY, THEN PROCEED LEFT 0INTO FIRGROVE ROAD AT TRAFFIC CIRCLE, LEFT INTO SPAANSCHEMAT RIVER ROAD, WHICH BECOMES ORPEN ROAD, DROP-OFF ONLY BEFORE TOKAI ROAD, CONTINUE AROUND TRAFFIC CIRCLE OP.8247026. (2) MAKA PHILDA NDILEKA PN ID NO 6309070664080. (3) DISTRICT: WYNBERG. POSTAL ADDRESS: 96 IBIS STREET, WESTLAKE, 7800 C/O CONSTANTIA -WYNBERG TAXI ASSO 207 TALAIN BUILDING, MAYNARD ROAD, WYNBERG, 7800. (4) NEW APPLICATION. (5) 1 X 14 PASSENGERS. (6) THE CONVEYANCE OF TAXI PASSENGERS. (7) AUTHORITY: 19.WYNBERG - CONSTANTIA _____ FROM TAXI RANK IN STATION ROAD WYNBERG, INTO MAYNARD ROAD, LEFT INTO MAIN ROAD, RIGHT INTO CONSTANTIA ROAD, RIGHT INTO ALPHEN ROAD, LEFT INTO BROMMERSVLEI ROAD, LEFT INTO MAIN ROAD INTO CONSTANTIA AND RETURN ALONG THE SAME ROUTE. 563.WYNBERG - CONSTANTIA _____ FROM TAXI RANK AT WYNBERG RAILWAY STATION WYNBERG, INTO STATION ROAD, INTO MAYNARD ROAD, LEFT INTO MAIN ROAD, RIGHT INTO DESSIE ROAD, INTO GABRIEL ROAD, RIGHT INTO DOORDRIFT ROAD, INTO SPAANSCHEMAT RIVER ROAD, LEFT INTO KENDAL ROAD, RIGHT INTO EDISON ROAD, INTO HUXLEY ROAD, RIGHT INTO LADIES

KENDAL ROAD, RIGHT INTO EDISON ROAD, INTO HUXLEY ROAD, RIGHT INTO LADIH MILE ROAD, LEFT INTO SPAANSCHEMAT RIVER ROAD CONSTANTIA AND RETURN AS FOLLOWS: RIGHT INTO NOVA CONSTANTIA ROAD, INTO NOVA KLEIN, INTO CRAFT ROAD,

INTO PAGGELSVLEI ROAD, INTO CONSTANTIA MAIN ROAD TO CONSTANTIA NECK, INTO CONSTANTIA MAIN ROAD TO WYNBERG RAILWAY STATION WYNBERG SUBJECT TO THE CONDITION THAT NO PASSENGERS ARE PICKED UP AT CONSTANTIA NECK AND THAT VEHICLES MAY NOT ENTER CONSTANTIA VILLAGE 295.WYNBERG - RETREAT _____ FROM TAXI RANK AT WYNBERG RAILWAY STATION, INTO MAYNARD ROAD, LEFT INTO MAIN ROAD, STRAIGHT DOWN MAIN ROAD, LEFT INTO ZWAANS ROAD, LEFT INTO RETREAT RAILWAY STATION AND RETURN ALONG THE SAME ROUTE SUBJECT TO THE CONDITION THAT ON THE FORWARD JOURNEY NO PASSENGERS WILL BE PICKED UP AFTER LEAVING WYNBERG AND FURTHER THAT THE PASSENGERS ARE ONLY DROPPED OFF AT RETREAT RAILWAY STATION. H70.WYNBERG - CONSTANTIA: SWEETVALLEY _____ FROM STATION ROAD WYNBERG TAXI RANK, LEFT INTO MAYNARD ROAD, RIGHT INTO DESSIE ROAD, LEFT INTO GABRIEL ROAD, RIGHT INTO DOORDRIFT ROAD, LEFT INTO VAN RHYN ROAD, LEFT INTO WALLOON ROAD, LEFT INTO KENDAL ROAD, RIGHT INTO EDISON DRIVE, RIGHT INTO HUXLEY DRIVE, LEFT INTO LADIES MILE AND AT TRAFFIC CIRCLE PROCEED LEFT INTO FIRGROVE ROAD AND DROP-OFF, THEN PROCEED ON FIRGROVE STRAIGHT INTO HEERENGRACHT ROAD, RIGHT INTO LADIES MILE AND DROP-OFF ONLY, THEN PROCEED LEFT 0INTO FIRGROVE ROAD AT TRAFFIC CIRCLE, LEFT INTO SPAANSCHEMAT RIVER ROAD, WHICH BECOMES ORPEN ROAD, DROP-OFF ONLY BEFORE TOKAI ROAD, CONTINUE AROUND TRAFFIC CIRCLE . OP.8247027. (2) MGEDEZI ZANEMVULA LIVINGSTONE ZL ID NO 6409135788088. (3) DISTRICT: WYNBERG. POSTAL ADDRESS: 7396 MKHONZA STREET, IMIZAMO YETHU, HOUT BAY, 7800 C/O CONSTANTIA - WYNBERG TAXI ASSO 207 TALAIN BUILDING, MAYNARD ROAD, WYNBERG, 7800. (4) NEW APPLICATION. (5) 1 X 14 PASSENGERS. (6) THE CONVEYANCE OF TAXI PASSENGERS. (7) AUTHORITY: 19.WYNBERG - CONSTANTIA _____ FROM TAXI RANK IN STATION ROAD WYNBERG, INTO MAYNARD ROAD, LEFT INTO MAIN ROAD, RIGHT INTO CONSTANTIA ROAD, RIGHT INTO ALPHEN ROAD, LEFT INTO BROMMERSVLEI ROAD, LEFT INTO MAIN ROAD INTO CONSTANTIA AND RETURN ALONG THE SAME ROUTE. 563.WYNBERG - CONSTANTIA _____ FROM TAXI RANK AT WYNBERG RAILWAY STATION WYNBERG, INTO STATION ROAD, INTO MAYNARD ROAD, LEFT INTO MAIN ROAD, RIGHT INTO DESSIE ROAD, INTO GABRIEL ROAD, RIGHT INTO DOORDRIFT ROAD, INTO SPAANSCHEMAT RIVER ROAD, LEFT INTO KENDAL ROAD, RIGHT INTO EDISON ROAD, INTO HUXLEY ROAD, RIGHT INTO LADIES MILE ROAD, LEFT INTO SPAANSCHEMAT RIVER ROAD CONSTANTIA AND RETURN AS FOLLOWS: RIGHT INTO NOVA CONSTANTIA ROAD, INTO NOVA KLEIN, INTO CRAFT ROAD, INTO PAGGELSVLEI ROAD, INTO CONSTANTIA MAIN ROAD TO CONSTANTIA NECK, INTO CONSTANTIA MAIN ROAD TO WYNBERG RAILWAY STATION WYNBERG SUBJECT TO THE CONDITION THAT NO PASSENGERS ARE PICKED UP AT CONSTANTIA NECK AND THAT VEHICLES MAY NOT ENTER CONSTANTIA VILLAGE 295.WYNBERG - RETREAT FROM TAXI RANK AT WYNBERG RAILWAY STATION, INTO MAYNARD ROAD, LEFT INTO

MAIN ROAD, STRAIGHT DOWN MAIN ROAD, LEFT INTO ZWAANS ROAD, LEFT INTO RETREAT RAILWAY STATION AND RETURN ALONG THE SAME ROUTE SUBJECT TO THE

CONDITION THAT ON THE FORWARD JOURNEY NO PASSENGERS WILL BE PICKED UP AFTER LEAVING WYNBERG AND FURTHER THAT THE PASSENGERS ARE ONLY DROPPED OFF AT RETREAT RAILWAY STATION. H70.WYNBERG - CONSTANTIA: SWEETVALLEY _____ FROM STATION ROAD WYNBERG TAXI RANK, LEFT INTO MAYNARD ROAD, RIGHT INTO DESSIE ROAD, LEFT INTO GABRIEL ROAD, RIGHT INTO DOORDRIFT ROAD, LEFT INTO VAN RHYN ROAD, LEFT INTO WALLOON ROAD, LEFT INTO KENDAL ROAD, RIGHT INTO EDISON DRIVE, RIGHT INTO HUXLEY DRIVE, LEFT INTO LADIES MILE AND AT TRAFFIC CIRCLE PROCEED LEFT INTO FIRGROVE ROAD AND DROP-OFF, THEN PROCEED ON FIRGROVE STRAIGHT INTO HEERENGRACHT ROAD, RIGHT INTO LADIES MILE AND DROP-OFF ONLY, THEN PROCEED LEFT 0INTO FIRGROVE ROAD AT TRAFFIC CIRCLE, LEFT INTO SPAANSCHEMAT RIVER ROAD, WHICH BECOMES ORPEN ROAD, DROP-OFF ONLY BEFORE TOKAI ROAD, CONTINUE AROUND TRAFFIC CIRCLE OP.8247028. (2) MGEDEZI ZANEMVULA LIVINGSTONE ZL ID NO 6409135788088. (3) DISTRICT: WYNBERG. POSTAL ADDRESS: 7396 MKHONZA STREET, IMIZAMO YETHU, HOUT BAY, 7800 C/O CONSTANTIA - WYNBERG TAXI ASSO 207 TALAIN BUILDING, MAYNARD ROAD, WYNBERG, 7800. (4) NEW APPLICATION. (5) 1 X 14 PASSENGERS. (6) THE CONVEYANCE OF TAXI PASSENGERS. (7) AUTHORITY: 19.WYNBERG - CONSTANTIA _____ FROM TAXI RANK IN STATION ROAD WYNBERG, INTO MAYNARD ROAD, LEFT INTO MAIN ROAD, RIGHT INTO CONSTANTIA ROAD, RIGHT INTO ALPHEN ROAD, LEFT INTO BROMMERSVLEI ROAD, LEFT INTO MAIN ROAD INTO CONSTANTIA AND RETURN ALONG THE SAME ROUTE. 563.WYNBERG - CONSTANTIA -------FROM TAXI RANK AT WYNBERG RAILWAY STATION WYNBERG, INTO STATION ROAD, INTO MAYNARD ROAD, LEFT INTO MAIN ROAD, RIGHT INTO DESSIE ROAD, INTO GABRIEL ROAD, RIGHT INTO DOORDRIFT ROAD, INTO SPAANSCHEMAT RIVER ROAD, LEFT INTO KENDAL ROAD, RIGHT INTO EDISON ROAD, INTO HUXLEY ROAD, RIGHT INTO LADIES MILE ROAD, LEFT INTO SPAANSCHEMAT RIVER ROAD CONSTANTIA AND RETURN AS FOLLOWS: RIGHT INTO NOVA CONSTANTIA ROAD, INTO NOVA KLEIN, INTO CRAFT ROAD, INTO PAGGELSVLEI ROAD, INTO CONSTANTIA MAIN ROAD TO CONSTANTIA NECK, INTO CONSTANTIA MAIN ROAD TO WYNBERG RAILWAY STATION WYNBERG SUBJECT TO THE CONDITION THAT NO PASSENGERS ARE PICKED UP AT CONSTANTIA NECK AND THAT VEHICLES MAY NOT ENTER CONSTANTIA VILLAGE 295.WYNBERG - RETREAT _____ FROM TAXI RANK AT WYNBERG RAILWAY STATION, INTO MAYNARD ROAD, LEFT INTO MAIN ROAD, STRAIGHT DOWN MAIN ROAD, LEFT INTO ZWAANS ROAD, LEFT INTO RETREAT RAILWAY STATION AND RETURN ALONG THE SAME ROUTE SUBJECT TO THE CONDITION THAT ON THE FORWARD JOURNEY NO PASSENGERS WILL BE PICKED UP AFTER LEAVING WYNBERG AND FURTHER THAT THE PASSENGERS ARE ONLY DROPPED OFF AT RETREAT RAILWAY STATION. H70.WYNBERG - CONSTANTIA: SWEETVALLEY _____ FROM STATION ROAD WYNBERG TAXI RANK, LEFT INTO MAYNARD ROAD, RIGHT INTO DESSIE ROAD, LEFT INTO GABRIEL ROAD, RIGHT INTO DOORDRIFT ROAD, LEFT INTO VAN RHYN ROAD, LEFT INTO WALLOON ROAD, LEFT INTO KENDAL ROAD, RIGHT INTO

EDISON DRIVE, RIGHT INTO HUXLEY DRIVE, LEFT INTO LADIES MILE AND AT TRAFFIC CIRCLE PROCEED LEFT INTO FIRGROVE ROAD AND DROP-OFF, THEN PROCEED ON FIRGROVE STRAIGHT INTO HEERENGRACHT ROAD, RIGHT INTO LADIES MILE AND DROP-OFF ONLY, THEN PROCEED LEFT 0INTO FIRGROVE ROAD AT TRAFFIC CIRCLE, LEFT INTO SPAANSCHEMAT RIVER ROAD, WHICH BECOMES ORPEN ROAD, DROP-OFF ONLY BEFORE TOKAI ROAD, CONTINUE AROUND TRAFFIC CIRCLE OP.8247029. (2) SOUTHGATE HILTON ERROL HE ID NO 6710055193088. (3) DISTRICT: WYNBERG. POSTAL ADDRESS: 9 CLARE ROAD, WYNBERG, 7800 C/O CONSTANTIA - WYNBERG TAXI ASSO 207 TALAIN BUILDING, MAYNARD ROAD, WYNBERG, 7800. (4) NEW APPLICATION. (5) 1 X 14 PASSENGERS. (6) THE CONVEYANCE OF TAXI PASSENGERS. (7) AUTHORITY: 19.WYNBERG - CONSTANTIA _____ FROM TAXI RANK IN STATION ROAD WYNBERG, INTO MAYNARD ROAD, LEFT INTO MAIN ROAD, RIGHT INTO CONSTANTIA ROAD, RIGHT INTO ALPHEN ROAD, LEFT INTO BROMMERSVLEI ROAD, LEFT INTO MAIN ROAD INTO CONSTANTIA AND RETURN ALONG THE SAME ROUTE. 563.WYNBERG - CONSTANTIA _____ FROM TAXI RANK AT WYNBERG RAILWAY STATION WYNBERG, INTO STATION ROAD, TNTO MAYNARD ROAD, LEFT INTO MAIN ROAD, RIGHT INTO DESSIE ROAD, INTO GABRIEL ROAD, RIGHT INTO DOORDRIFT ROAD, INTO SPAANSCHEMAT RIVER ROAD, LEFT INTO KENDAL ROAD, RIGHT INTO EDISON ROAD, INTO HUXLEY ROAD, RIGHT INTO LADIES MILE ROAD, LEFT INTO SPAANSCHEMAT RIVER ROAD CONSTANTIA AND RETURN AS FOLLOWS: RIGHT INTO NOVA CONSTANTIA ROAD, INTO NOVA KLEIN, INTO CRAFT ROAD, INTO PAGGELSVLEI ROAD, INTO CONSTANTIA MAIN ROAD TO CONSTANTIA NECK, INTO CONSTANTIA MAIN ROAD TO WYNBERG RAILWAY STATION WYNBERG SUBJECT TO THE CONDITION THAT NO PASSENGERS ARE PICKED UP AT CONSTANTIA NECK AND THAT VEHICLES MAY NOT ENTER CONSTANTIA VILLAGE 295.WYNBERG - RETREAT _____ FROM TAXI RANK AT WYNBERG RAILWAY STATION, INTO MAYNARD ROAD, LEFT INTO MAIN ROAD, STRAIGHT DOWN MAIN ROAD, LEFT INTO ZWAANS ROAD, LEFT INTO RETREAT RAILWAY STATION AND RETURN ALONG THE SAME ROUTE SUBJECT TO THE CONDITION THAT ON THE FORWARD JOURNEY NO PASSENGERS WILL BE PICKED UP AFTER LEAVING WYNBERG AND FURTHER THAT THE PASSENGERS ARE ONLY DROPPED OFF AT RETREAT RAILWAY STATION. H70.WYNBERG - CONSTANTIA: SWEETVALLEY _____ FROM STATION ROAD WYNBERG TAXI RANK, LEFT INTO MAYNARD ROAD, RIGHT INTO DESSIE ROAD, LEFT INTO GABRIEL ROAD, RIGHT INTO DOORDRIFT ROAD, LEFT INTO VAN RHYN ROAD, LEFT INTO WALLOON ROAD, LEFT INTO KENDAL ROAD, RIGHT INTO EDISON DRIVE, RIGHT INTO HUXLEY DRIVE, LEFT INTO LADIES MILE AND AT TRAFFIC CIRCLE PROCEED LEFT INTO FIRGROVE ROAD AND DROP-OFF, THEN PROCEED ON FIRGROVE STRAIGHT INTO HEERENGRACHT ROAD, RIGHT INTO LADIES MILE AND DROP-OFF ONLY, THEN PROCEED LEFT 0INTO FIRGROVE ROAD AT TRAFFIC CIRCLE, LEFT INTO SPAANSCHEMAT RIVER ROAD, WHICH BECOMES ORPEN ROAD, DROP-OFF ONLY BEFORE TOKAI ROAD, CONTINUE AROUND TRAFFIC CIRCLE .

OP.8247030. (2) SOUTHGATE HILTON ERROL HE ID NO 6710055193088. (3) DISTRICT: WYNBERG. POSTAL ADDRESS: 9 CLARE ROAD, WYNBERG, 7800 C/O CONSTANTIA - WYNBERG TAXI ASSO 207 TALAIN BUILDING, MAYNARD ROAD, WYNBERG, 7800. (4) NEW APPLICATION. (5) 1 X 14 PASSENGERS. (6) THE CONVEYANCE OF TAXI PASSENGERS. (7) AUTHORITY: 19.WYNBERG - CONSTANTIA _____ FROM TAXI RANK IN STATION ROAD WYNBERG, INTO MAYNARD ROAD, LEFT INTO MAIN ROAD, RIGHT INTO CONSTANTIA ROAD, RIGHT INTO ALPHEN ROAD, LEFT INTO BROMMERSVLEI ROAD, LEFT INTO MAIN ROAD INTO CONSTANTIA AND RETURN ALONG THE SAME ROUTE. 563.WYNBERG - CONSTANTIA _____ FROM TAXI RANK AT WYNBERG RAILWAY STATION WYNBERG, INTO STATION ROAD, INTO MAYNARD ROAD, LEFT INTO MAIN ROAD, RIGHT INTO DESSIE ROAD, INTO GABRIEL ROAD, RIGHT INTO DOORDRIFT ROAD, INTO SPAANSCHEMAT RIVER ROAD, LEFT INTO KENDAL ROAD, RIGHT INTO EDISON ROAD, INTO HUXLEY ROAD, RIGHT INTO LADIES MILE ROAD, LEFT INTO SPAANSCHEMAT RIVER ROAD CONSTANTIA AND RETURN AS FOLLOWS: RIGHT INTO NOVA CONSTANTIA ROAD, INTO NOVA KLEIN, INTO CRAFT ROAD, INTO PAGGELSVLEI ROAD, INTO CONSTANTIA MAIN ROAD TO CONSTANTIA NECK, INTO CONSTANTIA MAIN ROAD TO WYNBERG RAILWAY STATION WYNBERG SUBJECT TO THE CONDITION THAT NO PASSENGERS ARE PICKED UP AT CONSTANTIA NECK AND THAT VEHICLES MAY NOT ENTER CONSTANTIA VILLAGE 295.WYNBERG - RETREAT _____ FROM TAXI RANK AT WYNBERG RAILWAY STATION, INTO MAYNARD ROAD, LEFT INTO MAIN ROAD, STRAIGHT DOWN MAIN ROAD, LEFT INTO ZWAANS ROAD, LEFT INTO RETREAT RAILWAY STATION AND RETURN ALONG THE SAME ROUTE SUBJECT TO THE CONDITION THAT ON THE FORWARD JOURNEY NO PASSENGERS WILL BE PICKED UP AFTER LEAVING WYNBERG AND FURTHER THAT THE PASSENGERS ARE ONLY DROPPED OFF AT RETREAT RAILWAY STATION. H70.WYNBERG - CONSTANTIA: SWEETVALLEY _____ FROM STATION ROAD WYNBERG TAXI RANK, LEFT INTO MAYNARD ROAD, RIGHT INTO DESSIE ROAD, LEFT INTO GABRIEL ROAD, RIGHT INTO DOORDRIFT ROAD, LEFT INTO VAN RHYN ROAD, LEFT INTO WALLOON ROAD, LEFT INTO KENDAL ROAD, RIGHT INTO EDISON DRIVE, RIGHT INTO HUXLEY DRIVE, LEFT INTO LADIES MILE AND AT TRAFFIC CIRCLE PROCEED LEFT INTO FIRGROVE ROAD AND DROP-OFF, THEN PROCEED ON FIRGROVE STRAIGHT INTO HEERENGRACHT ROAD, RIGHT INTO LADIES MILE AND DROP-OFF ONLY, THEN PROCEED LEFT 0INTO FIRGROVE ROAD AT TRAFFIC CIRCLE, LEFT INTO SPAANSCHEMAT RIVER ROAD, WHICH BECOMES ORPEN ROAD, DROP-OFF ONLY BEFORE TOKAI ROAD, CONTINUE AROUND TRAFFIC CIRCLE OP.8247031. (2) LIBAZI ERNEST NKOSAYITHETI EN ID NO 6911115327084. (3) DISTRICT: WYNBERG. POSTAL ADDRESS: NO.96 LYNX WAY, WESTLAKE, 7945 C/O CONSTANTIA - WYNBERG TAXI ASSO 207 TALAIN BUILDING, MAYNARD ROAD, WYNBERG, 7800. (4) NEW APPLICATION. (5) 1 X 14 PASSENGERS. (6) THE CONVEYANCE OF TAXI PASSENGERS. (7) AUTHORITY: 19.WYNBERG - CONSTANTIA _____ FROM TAXI RANK IN STATION ROAD WYNBERG, INTO MAYNARD ROAD, LEFT INTO MAIN ROAD, RIGHT INTO CONSTANTIA ROAD, RIGHT INTO ALPHEN ROAD, LEFT INTO

BROMMERSVLEI ROAD, LEFT INTO MAIN ROAD INTO CONSTANTIA AND RETURN ALONG THE SAME ROUTE. 563.WYNBERG - CONSTANTIA _____ FROM TAXI RANK AT WYNBERG RAILWAY STATION WYNBERG, INTO STATION ROAD, TNTO MAYNARD ROAD, LEFT INTO MAIN ROAD, RIGHT INTO DESSIE ROAD, INTO GABRIEL ROAD, RIGHT INTO DOORDRIFT ROAD, INTO SPAANSCHEMAT RIVER ROAD, LEFT INTO KENDAL ROAD, RIGHT INTO EDISON ROAD, INTO HUXLEY ROAD, RIGHT INTO LADIES MILE ROAD, LEFT INTO SPAANSCHEMAT RIVER ROAD CONSTANTIA AND RETURN AS FOLLOWS: RIGHT INTO NOVA CONSTANTIA ROAD, INTO NOVA KLEIN, INTO CRAFT ROAD, INTO PAGGELSVLEI ROAD, INTO CONSTANTIA MAIN ROAD TO CONSTANTIA NECK, INTO CONSTANTIA MAIN ROAD TO WYNBERG RAILWAY STATION WYNBERG SUBJECT TO THE CONDITION THAT NO PASSENGERS ARE PICKED UP AT CONSTANTIA NECK AND THAT VEHICLES MAY NOT ENTER CONSTANTIA VILLAGE 295.WYNBERG - RETREAT _____ FROM TAXI RANK AT WYNBERG RAILWAY STATION, INTO MAYNARD ROAD, LEFT INTO MAIN ROAD, STRAIGHT DOWN MAIN ROAD, LEFT INTO ZWAANS ROAD, LEFT INTO RETREAT RAILWAY STATION AND RETURN ALONG THE SAME ROUTE SUBJECT TO THE CONDITION THAT ON THE FORWARD JOURNEY NO PASSENGERS WILL BE PICKED UP AFTER LEAVING WYNBERG AND FURTHER THAT THE PASSENGERS ARE ONLY DROPPED OFF AT RETREAT RAILWAY STATION. H70.WYNBERG - CONSTANTIA: SWEETVALLEY ------FROM STATION ROAD WYNBERG TAXI RANK, LEFT INTO MAYNARD ROAD, RIGHT INTO DESSIE ROAD, LEFT INTO GABRIEL ROAD, RIGHT INTO DOORDRIFT ROAD, LEFT INTO VAN RHYN ROAD, LEFT INTO WALLOON ROAD, LEFT INTO KENDAL ROAD, RIGHT INTO EDISON DRIVE, RIGHT INTO HUXLEY DRIVE, LEFT INTO LADIES MILE AND AT TRAFFIC CIRCLE PROCEED LEFT INTO FIRGROVE ROAD AND DROP-OFF, THEN PROCEED ON FIRGROVE STRAIGHT INTO HEERENGRACHT ROAD, RIGHT INTO LADIES MILE AND DROP-OFF ONLY, THEN PROCEED LEFT 0INTO FIRGROVE ROAD AT TRAFFIC CIRCLE, LEFT INTO SPAANSCHEMAT RIVER ROAD, WHICH BECOMES ORPEN ROAD, DROP-OFF ONLY BEFORE TOKAI ROAD, CONTINUE AROUND TRAFFIC CIRCLE . OP.8247032. (2) MAKHUNI MICHAEL M ID NO 7002026841089. (3) DISTRICT: WYNBERG. POSTAL ADDRESS: 1461 POKELA RD, MASIPHUMELELE, FISH HOEK, 7975 C/O CONSTANTIA - WYNBERG TAXI ASSO 207 TALAIN BUILDING, MAYNARD ROAD, WYNBERG, 7800. (4) NEW APPLICATION. (5) 1 X 14 PASSENGERS. (6) THE CONVEYANCE OF TAXI PASSENGERS. (7) AUTHORITY: 19.WYNBERG - CONSTANTIA _____ FROM TAXI RANK IN STATION ROAD WYNBERG, INTO MAYNARD ROAD, LEFT INTO MAIN ROAD, RIGHT INTO CONSTANTIA ROAD, RIGHT INTO ALPHEN ROAD, LEFT INTO BROMMERSVLEI ROAD, LEFT INTO MAIN ROAD INTO CONSTANTIA AND RETURN ALONG THE SAME ROUTE. 563.WYNBERG - CONSTANTIA _____ FROM TAXI RANK AT WYNBERG RAILWAY STATION WYNBERG, INTO STATION ROAD, INTO MAYNARD ROAD, LEFT INTO MAIN ROAD, RIGHT INTO DESSIE ROAD, INTO GABRIEL ROAD, RIGHT INTO DOORDRIFT ROAD, INTO SPAANSCHEMAT RIVER ROAD, LEFT INTO

KENDAL ROAD, RIGHT INTO EDISON ROAD, INTO HUXLEY ROAD, RIGHT INTO LADIES MILE ROAD, LEFT INTO SPAANSCHEMAT RIVER ROAD CONSTANTIA AND RETURN AS FOLLOWS: RIGHT INTO NOVA CONSTANTIA ROAD, INTO NOVA KLEIN, INTO CRAFT ROAD, INTO PAGGELSVLEI ROAD, INTO CONSTANTIA MAIN ROAD TO CONSTANTIA NECK, INTO CONSTANTIA MAIN ROAD TO WYNBERG RAILWAY STATION WYNBERG SUBJECT TO THE CONDITION THAT NO PASSENGERS ARE PICKED UP AT CONSTANTIA NECK AND THAT VEHICLES MAY NOT ENTER CONSTANTIA VILLAGE 295.WYNBERG - RETREAT _____ FROM TAXI RANK AT WYNBERG RAILWAY STATION, INTO MAYNARD ROAD, LEFT INTO MAIN ROAD, STRAIGHT DOWN MAIN ROAD, LEFT INTO ZWAANS ROAD, LEFT INTO RETREAT RAILWAY STATION AND RETURN ALONG THE SAME ROUTE SUBJECT TO THE CONDITION THAT ON THE FORWARD JOURNEY NO PASSENGERS WILL BE PICKED UP AFTER LEAVING WYNBERG AND FURTHER THAT THE PASSENGERS ARE ONLY DROPPED OFF AT RETREAT RAILWAY STATION. H70.WYNBERG - CONSTANTIA: SWEETVALLEY _____ FROM STATION ROAD WYNBERG TAXI RANK, LEFT INTO MAYNARD ROAD, RIGHT INTO DESSIE ROAD, LEFT INTO GABRIEL ROAD, RIGHT INTO DOORDRIFT ROAD, LEFT INTO VAN RHYN ROAD, LEFT INTO WALLOON ROAD, LEFT INTO KENDAL ROAD, RIGHT INTO EDISON DRIVE, RIGHT INTO HUXLEY DRIVE, LEFT INTO LADIES MILE AND AT TRAFFIC CIRCLE PROCEED LEFT INTO FIRGROVE ROAD AND DROP-OFF, THEN PROCEED ON FIRGROVE STRAIGHT INTO HEERENGRACHT ROAD, RIGHT INTO LADIES MILE AND DROP-OFF ONLY, THEN PROCEED LEFT 0INTO FIRGROVE ROAD AT TRAFFIC CIRCLE, LEFT INTO SPAANSCHEMAT RIVER ROAD, WHICH BECOMES ORPEN ROAD, DROP-OFF ONLY BEFORE TOKAI ROAD, CONTINUE AROUND TRAFFIC CIRCLE OP.8247033. (2) KWELEMTINI MXOLISI M ID NO 7310105660084. (3) DISTRICT: WYNBERG. POSTAL ADDRESS: 107 LINKS WAY, WESTLAKE, TOKAI, 7945 C/O CONSTANTIA - WYNBERG TAXI ASSO 207 TALAIN BUILDING, MAYNARD ROAD, WYNBERG, 7800. (4) NEW APPLICATION. (5) 1 X 14 PASSENGERS. (6) THE CONVEYANCE OF TAXI PASSENGERS. (7) AUTHORITY: 19.WYNBERG - CONSTANTIA _____ FROM TAXI RANK IN STATION ROAD WYNBERG, INTO MAYNARD ROAD, LEFT INTO MAIN ROAD, RIGHT INTO CONSTANTIA ROAD, RIGHT INTO ALPHEN ROAD, LEFT INTO BROMMERSVLEI ROAD, LEFT INTO MAIN ROAD INTO CONSTANTIA AND RETURN ALONG THE SAME ROUTE. 563.WYNBERG - CONSTANTIA _____ FROM TAXI RANK AT WYNBERG RAILWAY STATION WYNBERG, INTO STATION ROAD, TNTO MAYNARD ROAD, LEFT INTO MAIN ROAD, RIGHT INTO DESSIE ROAD, INTO GABRIEL ROAD, RIGHT INTO DOORDRIFT ROAD, INTO SPAANSCHEMAT RIVER ROAD, LEFT INTO KENDAL ROAD, RIGHT INTO EDISON ROAD, INTO HUXLEY ROAD, RIGHT INTO LADIES MILE ROAD, LEFT INTO SPAANSCHEMAT RIVER ROAD CONSTANTIA AND RETURN AS FOLLOWS: RIGHT INTO NOVA CONSTANTIA ROAD, INTO NOVA KLEIN, INTO CRAFT ROAD. INTO PAGGELSVLEI ROAD, INTO CONSTANTIA MAIN ROAD TO CONSTANTIA NECK, INTO CONSTANTIA MAIN ROAD TO WYNBERG RAILWAY STATION WYNBERG SUBJECT TO THE CONDITION THAT NO PASSENGERS ARE PICKED UP AT CONSTANTIA NECK AND THAT VEHICLES MAY NOT ENTER CONSTANTIA VILLAGE 295.WYNBERG - RETREAT

FROM TAXI RANK AT WYNBERG RAILWAY STATION, INTO MAYNARD ROAD, LEFT INTO MAIN ROAD, STRAIGHT DOWN MAIN ROAD, LEFT INTO ZWAANS ROAD, LEFT INTO RETREAT RAILWAY STATION AND RETURN ALONG THE SAME ROUTE SUBJECT TO THE CONDITION THAT ON THE FORWARD JOURNEY NO PASSENGERS WILL BE PICKED UP AFTER LEAVING WYNBERG AND FURTHER THAT THE PASSENGERS ARE ONLY DROPPED OFF AT RETREAT RAILWAY STATION. H70.WYNBERG - CONSTANTIA: SWEETVALLEY _____ FROM STATION ROAD WYNBERG TAXI RANK, LEFT INTO MAYNARD ROAD, RIGHT INTO DESSIE ROAD, LEFT INTO GABRIEL ROAD, RIGHT INTO DOORDRIFT ROAD, LEFT INTO VAN RHYN ROAD, LEFT INTO WALLOON ROAD, LEFT INTO KENDAL ROAD, RIGHT INTO EDISON DRIVE, RIGHT INTO HUXLEY DRIVE, LEFT INTO LADIES MILE AND AT TRAFFIC CIRCLE PROCEED LEFT INTO FIRGROVE ROAD AND DROP-OFF, THEN PROCEED ON FIRGROVE STRAIGHT INTO HEERENGRACHT ROAD, RIGHT INTO LADIES MILE AND DROP-OFF ONLY, THEN PROCEED LEFT 0INTO FIRGROVE ROAD AT TRAFFIC CIRCLE, LEFT INTO SPAANSCHEMAT RIVER ROAD, WHICH BECOMES ORPEN ROAD, DROP-OFF ONLY BEFORE TOKAI ROAD, CONTINUE AROUND TRAFFIC CIRCLE OP.8247034. (2) MAZIBUKO LINDUBUHLE INNOCENT LI ID NO 7402205443089. (3) DISTRICT: WYNBERG. POSTAL ADDRESS: 207 TELIAN BUILDING, MAYNARD ROAD, WYNBERG, 7800 C/O CONSTANTIA - WYNBERG TAXI ASSO 207 TALAIN BUILDING, MAYNARD ROAD, WYNBERG, 7800. (4) NEW APPLICATION. (5) 1 X 14 PASSENGERS. (6) THE CONVEYANCE OF TAXI PASSENGERS. (7) AUTHORITY: 19.WYNBERG - CONSTANTIA _____ FROM TAXI RANK IN STATION ROAD WYNBERG, INTO MAYNARD ROAD, LEFT INTO MAIN ROAD, RIGHT INTO CONSTANTIA ROAD, RIGHT INTO ALPHEN ROAD, LEFT INTO BROMMERSVLEI ROAD, LEFT INTO MAIN ROAD INTO CONSTANTIA AND RETURN ALONG THE SAME ROUTE. 563.WYNBERG - CONSTANTIA _____ FROM TAXI RANK AT WYNBERG RAILWAY STATION WYNBERG, INTO STATION ROAD, TNTO MAYNARD ROAD, LEFT INTO MAIN ROAD, RIGHT INTO DESSIE ROAD, INTO GABRIEL ROAD, RIGHT INTO DOORDRIFT ROAD, INTO SPAANSCHEMAT RIVER ROAD, LEFT INTO KENDAL ROAD, RIGHT INTO EDISON ROAD, INTO HUXLEY ROAD, RIGHT INTO LADIES MILE ROAD, LEFT INTO SPAANSCHEMAT RIVER ROAD CONSTANTIA AND RETURN AS FOLLOWS: RIGHT INTO NOVA CONSTANTIA ROAD, INTO NOVA KLEIN, INTO CRAFT ROAD, INTO PAGGELSVLEI ROAD, INTO CONSTANTIA MAIN ROAD TO CONSTANTIA NECK, INTO CONSTANTIA MAIN ROAD TO WYNBERG RAILWAY STATION WYNBERG SUBJECT TO THE CONDITION THAT NO PASSENGERS ARE PICKED UP AT CONSTANTIA NECK AND THAT VEHICLES MAY NOT ENTER CONSTANTIA VILLAGE 295.WYNBERG - RETREAT _____ FROM TAXI RANK AT WYNBERG RAILWAY STATION, INTO MAYNARD ROAD, LEFT INTO MAIN ROAD, STRAIGHT DOWN MAIN ROAD, LEFT INTO ZWAANS ROAD, LEFT INTO RETREAT RAILWAY STATION AND RETURN ALONG THE SAME ROUTE SUBJECT TO THE CONDITION THAT ON THE FORWARD JOURNEY NO PASSENGERS WILL BE PICKED UP AFTER LEAVING WYNBERG AND FURTHER THAT THE PASSENGERS ARE ONLY DROPPED OFF AT RETREAT RAILWAY STATION.

H70.WYNBERG - CONSTANTIA: SWEETVALLEY

FROM STATION ROAD WYNBERG TAXI RANK, LEFT INTO MAYNARD ROAD, RIGHT INTO DESSIE ROAD, LEFT INTO GABRIEL ROAD, RIGHT INTO DOORDRIFT ROAD, LEFT INTO VAN RHYN ROAD, LEFT INTO WALLOON ROAD, LEFT INTO KENDAL ROAD, RIGHT INTO EDISON DRIVE, RIGHT INTO HUXLEY DRIVE, LEFT INTO LADIES MILE AND AT TRAFFIC CIRCLE PROCEED LEFT INTO FIRGROVE ROAD AND DROP-OFF, THEN PROCEED ON FIRGROVE STRAIGHT INTO HEERENGRACHT ROAD, RIGHT INTO LADIES MILE AND DROP-OFF ONLY, THEN PROCEED LEFT 0INTO FIRGROVE ROAD AT TRAFFIC CIRCLE, LEFT INTO SPAANSCHEMAT RIVER ROAD, WHICH BECOMES ORPEN ROAD, DROP-OFF ONLY BEFORE TOKAI ROAD, CONTINUE AROUND TRAFFIC CIRCLE OP.8247036. (2) MAZIBUKO LINDUBUHLE INNOCENT LI ID NO 7402205443089. (3) DISTRICT: WYNBERG. POSTAL ADDRESS: 207 TELIAN BUILDING, MAYNARD ROAD, WYNBERG, 7800 C/O CONSTANTIA - WYNBERG TAXI ASSO 207 TALAIN BUILDING, MAYNARD ROAD, WYNBERG, 7800. (4) NEW APPLICATION. (5) 1 X 14 PASSENGERS. (6) THE CONVEYANCE OF TAXI PASSENGERS. (7) AUTHORITY: 19.WYNBERG - CONSTANTIA _____ FROM TAXI RANK IN STATION ROAD WYNBERG, INTO MAYNARD ROAD, LEFT INTO MAIN ROAD, RIGHT INTO CONSTANTIA ROAD, RIGHT INTO ALPHEN ROAD, LEFT INTO BROMMERSVLEI ROAD, LEFT INTO MAIN ROAD INTO CONSTANTIA AND RETURN ALONG THE SAME ROUTE. 563.WYNBERG - CONSTANTIA _____ FROM TAXI RANK AT WYNBERG RAILWAY STATION WYNBERG, INTO STATION ROAD, TNTO MAYNARD ROAD, LEFT INTO MAIN ROAD, RIGHT INTO DESSIE ROAD, INTO GABRIEL ROAD, RIGHT INTO DOORDRIFT ROAD, INTO SPAANSCHEMAT RIVER ROAD, LEFT INTO KENDAL ROAD, RIGHT INTO EDISON ROAD, INTO HUXLEY ROAD, RIGHT INTO LADIES MILE ROAD, LEFT INTO SPAANSCHEMAT RIVER ROAD CONSTANTIA AND RETURN AS FOLLOWS: RIGHT INTO NOVA CONSTANTIA ROAD, INTO NOVA KLEIN, INTO CRAFT ROAD, INTO PAGGELSVLEI ROAD, INTO CONSTANTIA MAIN ROAD TO CONSTANTIA NECK, INTO CONSTANTIA MAIN ROAD TO WYNBERG RAILWAY STATION WYNBERG SUBJECT TO THE CONDITION THAT NO PASSENGERS ARE PICKED UP AT CONSTANTIA NECK AND THAT VEHICLES MAY NOT ENTER CONSTANTIA VILLAGE 295.WYNBERG - RETREAT _____ FROM TAXI RANK AT WYNBERG RAILWAY STATION, INTO MAYNARD ROAD, LEFT INTO MAIN ROAD, STRAIGHT DOWN MAIN ROAD, LEFT INTO ZWAANS ROAD, LEFT INTO RETREAT RAILWAY STATION AND RETURN ALONG THE SAME ROUTE SUBJECT TO THE CONDITION THAT ON THE FORWARD JOURNEY NO PASSENGERS WILL BE PICKED UP AFTER LEAVING WYNBERG AND FURTHER THAT THE PASSENGERS ARE ONLY DROPPED OFF AT RETREAT RAILWAY STATION. H70.WYNBERG - CONSTANTIA: SWEETVALLEY _____ FROM STATION ROAD WYNBERG TAXI RANK, LEFT INTO MAYNARD ROAD, RIGHT INTO DESSIE ROAD, LEFT INTO GABRIEL ROAD, RIGHT INTO DOORDRIFT ROAD, LEFT INTO VAN RHYN ROAD, LEFT INTO WALLOON ROAD, LEFT INTO KENDAL ROAD, RIGHT INTO EDISON DRIVE, RIGHT INTO HUXLEY DRIVE, LEFT INTO LADIES MILE AND AT TRAFFIC CIRCLE PROCEED LEFT INTO FIRGROVE ROAD AND DROP-OFF, THEN PROCEED ON FIRGROVE STRAIGHT INTO HEERENGRACHT ROAD, RIGHT INTO LADIES MILE AND DROP-OFF ONLY, THEN PROCEED LEFT 0INTO FIRGROVE ROAD AT TRAFFIC CIRCLE,

LEFT INTO SPAANSCHEMAT RIVER ROAD, WHICH BECOMES ORPEN ROAD, DROP-OFF ONLY BEFORE TOKAI ROAD, CONTINUE AROUND TRAFFIC CIRCLE OP.8247039. (2) NDAYI MZIKABAWO M ID NO 7803295575088. (3) DISTRICT: WYNBERG. POSTAL ADDRESS: 32 APPLE ROAD, CAPRICORN, MUIZENBERG, 7945 C/O CONSTANTIA - WYNBERG TAXI ASSO 207 TALAIN BUILDING, MAYNARD ROAD, WYNBERG, 7800. (4) NEW APPLICATION. (5) 1 X 14 PASSENGERS. (6) THE CONVEYANCE OF TAXI PASSENGERS. (7) AUTHORITY: 19.WYNBERG - CONSTANTIA _____ FROM TAXI RANK IN STATION ROAD WYNBERG, INTO MAYNARD ROAD, LEFT INTO MAIN ROAD, RIGHT INTO CONSTANTIA ROAD, RIGHT INTO ALPHEN ROAD, LEFT INTO BROMMERSVLEI ROAD, LEFT INTO MAIN ROAD INTO CONSTANTIA AND RETURN ALONG THE SAME ROUTE. 563.WYNBERG - CONSTANTIA _____ FROM TAXI RANK AT WYNBERG RAILWAY STATION WYNBERG, INTO STATION ROAD, TNTO MAYNARD ROAD, LEFT INTO MAIN ROAD, RIGHT INTO DESSIE ROAD, INTO GABRIEL ROAD, RIGHT INTO DOORDRIFT ROAD, INTO SPAANSCHEMAT RIVER ROAD, LEFT INTO KENDAL ROAD, RIGHT INTO EDISON ROAD, INTO HUXLEY ROAD, RIGHT INTO LADIES MILE ROAD, LEFT INTO SPAANSCHEMAT RIVER ROAD CONSTANTIA AND RETURN AS FOLLOWS: RIGHT INTO NOVA CONSTANTIA ROAD, INTO NOVA KLEIN, INTO CRAFT ROAD, INTO PAGGELSVLEI ROAD, INTO CONSTANTIA MAIN ROAD TO CONSTANTIA NECK, INTO CONSTANTIA MAIN ROAD TO WYNBERG RAILWAY STATION WYNBERG SUBJECT TO THE CONDITION THAT NO PASSENGERS ARE PICKED UP AT CONSTANTIA NECK AND THAT VEHICLES MAY NOT ENTER CONSTANTIA VILLAGE 295.WYNBERG - RETREAT _____ FROM TAXI RANK AT WYNBERG RAILWAY STATION, INTO MAYNARD ROAD, LEFT INTO MAIN ROAD, STRAIGHT DOWN MAIN ROAD, LEFT INTO ZWAANS ROAD, LEFT INTO RETREAT RAILWAY STATION AND RETURN ALONG THE SAME ROUTE SUBJECT TO THE CONDITION THAT ON THE FORWARD JOURNEY NO PASSENGERS WILL BE PICKED UP AFTER LEAVING WYNBERG AND FURTHER THAT THE PASSENGERS ARE ONLY DROPPED OFF AT RETREAT RAILWAY STATION. H70.WYNBERG - CONSTANTIA: SWEETVALLEY _____ FROM STATION ROAD WYNBERG TAXI RANK, LEFT INTO MAYNARD ROAD, RIGHT INTO DESSIE ROAD, LEFT INTO GABRIEL ROAD, RIGHT INTO DOORDRIFT ROAD, LEFT INTO VAN RHYN ROAD, LEFT INTO WALLOON ROAD, LEFT INTO KENDAL ROAD, RIGHT INTO EDISON DRIVE, RIGHT INTO HUXLEY DRIVE, LEFT INTO LADIES MILE AND AT TRAFFIC CIRCLE PROCEED LEFT INTO FIRGROVE ROAD AND DROP-OFF, THEN PROCEED ON FIRGROVE STRAIGHT INTO HEERENGRACHT ROAD, RIGHT INTO LADIES MILE AND DROP-OFF ONLY, THEN PROCEED LEFT 0INTO FIRGROVE ROAD AT TRAFFIC CIRCLE, LEFT INTO SPAANSCHEMAT RIVER ROAD, WHICH BECOMES ORPEN ROAD, DROP-OFF ONLY BEFORE TOKAI ROAD, CONTINUE AROUND TRAFFIC CIRCLE OP.8247040. (2) NDAYI MZIKABAWO M ID NO 7803295575088. (3) DISTRICT:

WYNBERG. POSTAL ADDRESS: 32 APPLE ROAD, CAPRICORN, MUIZENBERG, 7945 C/O CONSTANTIA - WYNBERG TAXI ASSO 207 TALAIN BUILDING, MAYNARD ROAD, WYNBERG, 7800. (4) NEW APPLICATION. (5) 1 X 14 PASSENGERS. (6) THE CONVEYANCE OF TAXI PASSENGERS. (7) AUTHORITY: 19.WYNBERG - CONSTANTIA

FROM TAXI RANK IN STATION ROAD WYNBERG, INTO MAYNARD ROAD, LEFT INTO MAIN ROAD, RIGHT INTO CONSTANTIA ROAD, RIGHT INTO ALPHEN ROAD, LEFT INTO BROMMERSVLEI ROAD, LEFT INTO MAIN ROAD INTO CONSTANTIA AND RETURN ALONG THE

SAME ROUTE.

563.WYNBERG - CONSTANTIA

FROM TAXI RANK AT WYNBERG RAILWAY STATION WYNBERG, INTO STATION ROAD, INTO

MAYNARD ROAD, LEFT INTO MAIN ROAD, RIGHT INTO DESSIE ROAD, INTO GABRIEL ROAD, RIGHT INTO DOORDRIFT ROAD, INTO SPAANSCHEMAT RIVER ROAD, LEFT INTO KENDAL ROAD, RIGHT INTO EDISON ROAD, INTO HUXLEY ROAD, RIGHT INTO LADIES MILE ROAD, LEFT INTO SPAANSCHEMAT RIVER ROAD CONSTANTIA AND RETURN AS FOLLOWS: RIGHT INTO NOVA CONSTANTIA ROAD, INTO NOVA KLEIN, INTO CRAFT ROAD,

INTO PAGGELSVLEI ROAD, INTO CONSTANTIA MAIN ROAD TO CONSTANTIA NECK, INTO CONSTANTIA MAIN ROAD TO WYNBERG RAILWAY STATION WYNBERG SUBJECT TO THE CONDITION THAT NO PASSENGERS ARE PICKED UP AT CONSTANTIA NECK AND THAT VEHICLES MAY NOT ENTER CONSTANTIA VILLAGE 295.WYNBERG - RETREAT

FROM TAXI RANK AT WYNBERG RAILWAY STATION, INTO MAYNARD ROAD, LEFT INTO MAIN ROAD, STRAIGHT DOWN MAIN ROAD, LEFT INTO ZWAANS ROAD, LEFT INTO RETREAT RAILWAY STATION AND RETURN ALONG THE SAME ROUTE SUBJECT TO THE CONDITION THAT ON THE FORWARD JOURNEY NO PASSENGERS WILL BE PICKED UP AFTER

LEAVING WYNBERG AND FURTHER THAT THE PASSENGERS ARE ONLY DROPPED OFF AT RETREAT RAILWAY STATION.

H70.WYNBERG - CONSTANTIA: SWEETVALLEY

FROM STATION ROAD WYNBERG TAXI RANK, LEFT INTO MAYNARD ROAD, RIGHT INTO DESSIE ROAD, LEFT INTO GABRIEL ROAD, RIGHT INTO DOORDRIFT ROAD, LEFT INTO VAN RHYN ROAD, LEFT INTO WALLOON ROAD, LEFT INTO KENDAL ROAD, RIGHT INTO EDISON DRIVE, RIGHT INTO HUXLEY DRIVE, LEFT INTO LADIES MILE AND AT TRAFFIC

CIRCLE PROCEED LEFT INTO FIRGROVE ROAD AND DROP-OFF, THEN PROCEED ON FIRGROVE STRAIGHT INTO HEERENGRACHT ROAD, RIGHT INTO LADIES MILE AND DROP-OFF ONLY, THEN PROCEED LEFT 0INTO FIRGROVE ROAD AT TRAFFIC CIRCLE, LEFT INTO SPAANSCHEMAT RIVER ROAD, WHICH BECOMES ORPEN ROAD, DROP-OFF ONLY

BEFORE TOKAI ROAD, CONTINUE AROUND TRAFFIC CIRCLE

OP.8247041. (2) NCAPAYI K K ID NO 8310255757085. (3) DISTRICT: WYNBERG. POSTAL ADDRESS: NY 61, N0100, GUGULETU, 7750 C/O CONSTANTIA - WYNBERG TAXI ASSO 207 TALAIN BUILDING, MAYNARD ROAD, WYNBERG, 7800. (4) NEW APPLICATION. (5) 1 X 14 PASSENGERS. (6) THE CONVEYANCE OF TAXI PASSENGERS. (7) AUTHORITY: 19.WYNBERG - CONSTANTIA

FROM TAXI RANK IN STATION ROAD WYNBERG, INTO MAYNARD ROAD, LEFT INTO MAIN ROAD, RIGHT INTO CONSTANTIA ROAD, RIGHT INTO ALPHEN ROAD, LEFT INTO BROMMERSVLEI ROAD, LEFT INTO MAIN ROAD INTO CONSTANTIA AND RETURN ALONG THE SAME ROUTE. 563.WYNBERG - CONSTANTIA FROM TAXI RANK AT WYNBERG RAILWAY STATION WYNBERG, INTO STATION ROAD, TNTO MAYNARD ROAD, LEFT INTO MAIN ROAD, RIGHT INTO DESSIE ROAD, INTO GABRIEL ROAD, RIGHT INTO DOORDRIFT ROAD, INTO SPAANSCHEMAT RIVER ROAD, LEFT INTO KENDAL ROAD, RIGHT INTO EDISON ROAD, INTO HUXLEY ROAD, RIGHT INTO LADIES MILE ROAD, LEFT INTO SPAANSCHEMAT RIVER ROAD CONSTANTIA AND RETURN AS FOLLOWS: RIGHT INTO NOVA CONSTANTIA ROAD, INTO NOVA KLEIN, INTO CRAFT ROAD, INTO PAGGELSVLEI ROAD, INTO CONSTANTIA MAIN ROAD TO CONSTANTIA NECK, INTO CONSTANTIA MAIN ROAD TO WYNBERG RAILWAY STATION WYNBERG SUBJECT TO THE CONDITION THAT NO PASSENGERS ARE PICKED UP AT CONSTANTIA NECK AND THAT VEHICLES MAY NOT ENTER CONSTANTIA VILLAGE 295.WYNBERG - RETREAT _____ FROM TAXI RANK AT WYNBERG RAILWAY STATION, INTO MAYNARD ROAD, LEFT INTO MAIN ROAD, STRAIGHT DOWN MAIN ROAD, LEFT INTO ZWAANS ROAD, LEFT INTO RETREAT RAILWAY STATION AND RETURN ALONG THE SAME ROUTE SUBJECT TO THE CONDITION THAT ON THE FORWARD JOURNEY NO PASSENGERS WILL BE PICKED UP AFTER LEAVING WYNBERG AND FURTHER THAT THE PASSENGERS ARE ONLY DROPPED OFF AT RETREAT RAILWAY STATION. H70.WYNBERG - CONSTANTIA: SWEETVALLEY -----FROM STATION ROAD WYNBERG TAXI RANK, LEFT INTO MAYNARD ROAD, RIGHT INTO DESSIE ROAD, LEFT INTO GABRIEL ROAD, RIGHT INTO DOORDRIFT ROAD, LEFT INTO VAN RHYN ROAD, LEFT INTO WALLOON ROAD, LEFT INTO KENDAL ROAD, RIGHT INTO EDISON DRIVE, RIGHT INTO HUXLEY DRIVE, LEFT INTO LADIES MILE AND AT TRAFFIC CIRCLE PROCEED LEFT INTO FIRGROVE ROAD AND DROP-OFF, THEN PROCEED ON FIRGROVE STRAIGHT INTO HEERENGRACHT ROAD, RIGHT INTO LADIES MILE AND DROP-OFF ONLY, THEN PROCEED LEFT 0INTO FIRGROVE ROAD AT TRAFFIC CIRCLE, LEFT INTO SPAANSCHEMAT RIVER ROAD, WHICH BECOMES ORPEN ROAD, DROP-OFF ONLY BEFORE TOKAI ROAD, CONTINUE AROUND TRAFFIC CIRCLE . OP.8247042. (2) NCAPAYI K K ID NO 8310255757085. (3) DISTRICT: WYNBERG. POSTAL ADDRESS: NY 61, N0100, GUGULETU, 7750 C/O CONSTANTIA - WYNBERG TAXI ASSO 207 TALAIN BUILDING, MAYNARD ROAD, WYNBERG, 7800. (4) NEW APPLICATION. (5) 1 X 14 PASSENGERS. (6) THE CONVEYANCE OF TAXI PASSENGERS. (7) AUTHORITY: 19.WYNBERG - CONSTANTIA

FROM TAXI RANK IN STATION ROAD WYNBERG, INTO MAYNARD ROAD, LEFT INTO MAIN ROAD, RIGHT INTO CONSTANTIA ROAD, RIGHT INTO ALPHEN ROAD, LEFT INTO BROMMERSVLEI ROAD, LEFT INTO MAIN ROAD INTO CONSTANTIA AND RETURN ALONG THE SAME ROUTE.

563.WYNBERG - CONSTANTIA

FROM TAXI RANK AT WYNBERG RAILWAY STATION WYNBERG, INTO STATION ROAD, INTO

MAYNARD ROAD, LEFT INTO MAIN ROAD, RIGHT INTO DESSIE ROAD, INTO GABRIEL ROAD, RIGHT INTO DOORDRIFT ROAD, INTO SPAANSCHEMAT RIVER ROAD, LEFT INTO KENDAL ROAD, RIGHT INTO EDISON ROAD, INTO HUXLEY ROAD, RIGHT INTO LADIES MILE ROAD, LEFT INTO SPAANSCHEMAT RIVER ROAD CONSTANTIA AND RETURN AS FOLLOWS: RIGHT INTO NOVA CONSTANTIA ROAD, INTO NOVA KLEIN, INTO CRAFT ROAD,

INTO PAGGELSVLEI ROAD, INTO CONSTANTIA MAIN ROAD TO CONSTANTIA NECK, INTO

FROM TAXI RANK AT WINBERG RAILWAY STATION, INTO MAINARD ROAD, LEFT INTO MAIN ROAD, STRAIGHT DOWN MAIN ROAD, LEFT INTO ZWAANS ROAD, LEFT INTO RETREAT RAILWAY STATION AND RETURN ALONG THE SAME ROUTE SUBJECT TO THE CONDITION THAT ON THE FORWARD JOURNEY NO PASSENGERS WILL BE PICKED UP AFTER

LEAVING WYNBERG AND FURTHER THAT THE PASSENGERS ARE ONLY DROPPED OFF AT RETREAT RAILWAY STATION.

H70.WYNBERG - CONSTANTIA: SWEETVALLEY

FROM STATION ROAD WYNBERG TAXI RANK, LEFT INTO MAYNARD ROAD, RIGHT INTO DESSIE ROAD, LEFT INTO GABRIEL ROAD, RIGHT INTO DOORDRIFT ROAD, LEFT INTO VAN RHYN ROAD, LEFT INTO WALLOON ROAD, LEFT INTO KENDAL ROAD, RIGHT INTO EDISON DRIVE, RIGHT INTO HUXLEY DRIVE, LEFT INTO LADIES MILE AND AT TRAFFIC CIRCLE PROCEED LEFT INTO FIRGROVE ROAD AND DROP-OFF, THEN PROCEED ON FIRGROVE STRAIGHT INTO HEERENGRACHT ROAD, RIGHT INTO LADIES MILE AND DROP-OFF ONLY, THEN PROCEED LEFT OINTO FIRGROVE ROAD AT TRAFFIC CIRCLE, LEFT INTO SPAANSCHEMAT RIVER ROAD, WHICH BECOMES ORPEN ROAD, DROP-OFF ONLY BEFORE TOKAI ROAD, CONTINUE AROUND TRAFFIC CIRCLE . OP.8247045. (2) SISELE BONILE LESLEY BL ID NO 7903145536080. (3)

DISTRICT: WORCESTER. POSTAL ADDRESS: 5 MAYINJANA STREET, ZWELITSHA, WORCESTER, 6852. (4) ADDITIONAL AUTHORITY, PERMIT NO. 1804034/0 FROM SISELE BONILE LESLEY BL (14 X PASSENGERS, DISTRICT: WORCESTER). (5) 1 X 14 PASSENGERS. (6) THE CONVEYANCE OF TAXI PASSENGERS. (7) AUTHORITY: Permit No. 1804034/0

N50 DE DOORNS - STERKSPRUIT

FROM DE DOORNS VIA N1, TOUWSRIVER, LAINGSBURG, BEAUFORT WEST, THREE SISTERS,RICHMOND, COLESBERG, BURGERSDORP, ALIWAL NORTH, LADY GREY TO STERKSPRUIT TAXI RANK AND RETURN VIA THE SAME ROUTE.

N51 DE DOORNS - VAALBANK

FROM DE DOORNS VIA N1, TOUWSRIVIER, LAINGSBURG, BEAUFORT WEST, RIGHT IN R61 ABERDEEN, LEFT IN N9, GRAAFF REINET, RIGHT R61 CRADOCK, TARKASTAD,

QUEENSTOWNT TO R592 NGONYAMA TO VAALBANK AND RETURN VIA THE SAME ROUTE. THE FOLLOWING CONDITIONS ARE IMPOSED ON THIS LONG DISTANCE OPERATING LICENCE IN TERMS OF SECTION 57(5) OF THE NLTA:

-

A) THAT NO ADDITIONAL FUEL TANK TO BE AFFIXED TO THE VEHICLE AND NO ADDITIONAL FUEL BE KEPT IN THE VEHICLE IN EXCESS OF THE CAPACITY OF THE

NORMAL TANK

B) THAT ON THE FORWARD JOURNEY, NO PASSENGERS ARE PICKED UP AFTER THE VEHICLE LEAVES THE LOADING POINT (RANK AT ORIGIN POINT OF JOURNEY) BAR CASES WHERE OTHER PICK UP POINTS ARE SPECIFIED IN THE OPERATING LICENCE.

C) THAT ON THE RETURN JOURNEY, NO PASSENGERS ARE LOADED ONCE THE VEHICLE LEAVES THE LOADING POINT SPECIFIED IN THE OPERATING LICENCE (B-POINT), BAR CASES WHERE OTHER PICK UP POINTS ARE SPECIFIED IN THE OPERATING

LICENCE D) THAT PASSENGERS ARE NOT PICKED UP AT ANY OTHER PUBLIC TRANSPORT FACILITY OTHER THAN THOSE SPECIFIED IN THE OPERATING LICENCE. E) THAT THE OPERATOR ONLY DISPLAYS THE LOGO OF THE ASSOCIATION HE OR SHE TS REGISTERED WITH. F) THAT ON THE FORWARD JOURNEY, NO PASSENGERS ARE PICKED UP AFTER THE VEHICLE LEAVES THE LOADING POINT (RANK AT ORIGIN POINT OF JOURNEY) BAR CASES WHERE OTHER PICK UP POINTS ARE SPECIFIED IN THE OPERATING LICENCE. G) THAT ON THE RETURN JOURNEY, NO PASSENGERS ARE LOADED ONCE THE VEHICLE LEAVES THE LOADING POINT SPECIFIED IN THE OPERATING LICENCE (B-POINT), BAR CASES WHERE OTHER PICK UP POINTS ARE SPECIFIED IN THE OPERATING LICENCE. H) HERE THE OPERATOR OR HIS OR HER AUTHORISED EMPLOYEES IS INVOLVED IN VIOLENT CONFRONTATIONS, THE OPERATING LICENCE WILL BE SUMMARILY CANCELLED USING THE PROVISIONS OF SECTION 79 OF THE NLTA. I) THE OPERATOR AND HIS OR HER AUTHORISED EMPLOYEES MAY NOT DISRUPT ANY GOVERNMENT MEETINGS. J) THE OPERATOR MUST ENSURE THAT THE DRIVER OF THE VEHICLE SPECIFIED IN THE OPERATING LICENCE IS PROPERLY LICENCED AND HOLD THE REQUIRED PROFESSIONAL DRIVING PERMIT (PRDP).E) THE OPERATOR OR HIS OR HER AUTHORISED EMPLOYEES MAY NOT THREATEN OR INTIMIDATE ANY PERSON OR FELLOW OPERATORS. K) THAT THE OPERATOR AND HIS OR HER AUTHORISED EMPLOYEES ALWAYS MAINTAIN GOOD RELATIONS WITH THE GOVERNMENT DEPARTMENTS. GENERIC CONDITIONS _____ A) A DUPLICATE ORIGINAL OPERATING LICENCE MARKED "FOR THE FILE" HAS BEEN ISSUED FOR THE SAME VEHICLE. THE SERIAL NUMBER OF THIS FACE VALUE DOCUMENT IS 3442589.THIS DUPLICATE DOCUMENT MUST BE KEPT IN A SAFE PLACE BY THE OPERATOR (NOT IN THE VEHICLE) AND CANNOT BE USED TO PROVIDE ANY FORM OF PUBLIC TRANSPORT SERVICE. B) WHERE THE ORIGINAL OPERATING LICENCE "MARKED FOR THE VEHICLE" IS LOST OR DAMAGED, THE HOLDER MUST IMMEDIATELY APPLY FOR A DUPLICATE OPERATING LICENCE. THE DUPLICATE ORIGINAL OPERATING LICENCE MARKED "FOR THE FILE" MAY HOWEVER BE USED BY THE OPERATOR DURING COURT CASES TO SHOW THAT THE VEHICLE IS LINKED TO A VALID OPERATING LICENCE. C) WHERE THE DUPLICATE ORIGINAL OPERATING LICENCE MARKED "FOR THE FILE" IS USED TO PROVIDE A PUBLIC TRANSPORT SERVICE WITH A VEHICLE NOT SPECIFIED THEREIN (DIFFERENT REGISTRATION, CHASSIS OR ENGINE NUMBER), THE OPERATING LICENCE WILL BE SUMMARILY WITHDRAWN USING THE PROVISIONS OF SECTION 79 OF THE NATIONAL LAND TRANSPORT ACT (ACT NO.5 OF 2009). IN SUCH CASES, THE OPERATOR WILL HAVE TO SURRENDER BOTH ORIGINAL OPERATING LICENCES AS WELL AS DISTINGUISHING MARKS RELATING TO THE SERVICE. D) THE VEHICLE SPECIFIED IN THIS OPERATING LICENCE MUST EITHER BE REGISTERED IN THE NAME OF THE OPERATING LICENCE HOLDER OR THE HOLDER MUST BE REGISTERED AS THE OPERATOR OF THAT VEHICLE IN TERMS OF A VEHICLE

LEASE AGREEMENT. WHERE SUCH A LEASE AGREEMENT IS TERMINATED PREMATURELY THE OPERATING LICENCE WILL BE SUSPENDED UNTIL A NEW VEHICLE IS PROCURED OR UNTIL A NEW LEASE AGREEMENT IS ENTERED INTO. ADDITIONAL AUTHORITY ------DE DOORNS - WORCESTER _____ FROM RETIEF STREET RIGHT IN VOORTREKKER ROAD LEFT IN MALHERBE STREET TO NONPARREL R143 RIGHT IN R143 TO N1 TO WORCESTER LEFT IN HIGH STREET, LEFT IN ADDERLEY STREET TO THE BACK OF POST OFFICE RANK AND RETURN TO DE DOORNS. OP.8247052. (2) MARY HARDING SCHOOL ID NO 1001225130000. (3) DISTRICT: WYNBERG. POSTAL ADDRESS: P O BOX 104, ATHLONE, ATHLONE, 7760. (4) NEW APPLICATION. (5) 1 X 25 PASSENGERS. (6) THE CONVEYANCE OF OTHER. (7) AUTHORITY: SCHOLAR TRANSPORT _____ FROM PLACE OF BUSINESS IN ATHLONE COLLECT LEARNERS IN THEIR AREAS OF RESIDENCES IN ATHLONE, HANOVER PARK, MANNENBERG, VAHALA PARK, BONTEHEUWEL, GUGULETU, LANGA AND KHAYELITSHA AND DROP THEM AT MARY HARDING SCHOOL IN OLD KLIPFONTEIN ROAD ATHLONE. TIME-TABLE _____ MORNINGS PICK-UP 07:00 - 08:30AM AFTERNOON 14:15 - 15:30PM OP.8247053. (2) MARY HARDING SCHOOL ID NO 1001225130000. (3) DISTRICT: WYNBERG. POSTAL ADDRESS: P O BOX 104, ATHLONE, ATHLONE, 7760. (4) NEW APPLICATION. (5) 1 X 23 PASSENGERS. (6) THE CONVEYANCE OF OTHER. (7) AUTHORITY: SCHOLAR TRANSPORT _____ FROM PLACE OF BUSINESS IN ATHLONE COLLECT LEARNERS IN THEIR AREAS OF RESIDENCES IN ATHLONE, HANOVER PARK, MANNENBERG, VAHALA PARK, BONTEHEUWEL, GUGULETU, LANGA AND KHAYELITSHA AND DROP THEM AT MARY HARDING SCHOOL IN OLD KLIPFONTEIN ROAD ATHLONE. TIME-TABLE _____ MORNINGS PICK-UP 07:00 - 08:30AM AFTERNOON 14:15 - 15:30PM OP.8247054. (2) MARY HARDING SCHOOL ID NO 1001225130000. (3) DISTRICT: CAPE TOWN. POSTAL ADDRESS: P O BOX 104, ATHLONE, ATHLONE, 7760. (4) NEW APPLICATION. (5) 1 X 24 PASSENGERS. (6) THE CONVEYANCE OF OTHER. (7) AUTHORITY: SCHOLARS TRANSPORT _____ FROM PLACE OF BUSINESS IN ATHLONE COLEECT LEARNERS IN THEIR AREAS OF RESIDENCES IN ATHLONE, HANOVER PARK, MANNENBERG, VAHALLA PARK, BONTEHEUWEL. GUGULETHU, LANGA AND KHAYELITSHA AND DROP THEM AT MARY HARDING SCHOOL IN

OLD KLIPFONTEIN ROAD ATHLONE PICK UP 07H00 - 08H00 (MORNING) 14H15 - 15H30 (AFTERNOON) OP.8247055. (2) KHANI MBUYISELI ALBERT MA ID NO 6808205379084. (3) DISTRICT: WORCESTER. POSTAL ADDRESS: PRIVAATSAK X3064, BRAMDVLEI GEVANGENIS, WORCESTER, 6549. (4) NEW APPLICATION. (5) 1 X 13 PASSENGERS. (6) THE CONVEYANCE OF TAXI PASSENGERS. (7) AUTHORITY: H77-DE DOORNS N1 - WORCESTER FRIN STATUIB RIAD DE DOORNS LEFT INTO RETIEF STREET, RIGHT IN VOORTREKKER ROAD, LEFT IN MALHERBE ROAD ON R1435 RIGHT IN R1438 TO N1, RIGHT IN N1 TO WORCESTER LEFT HIGH STREET, LEFT IN ADDERLEY STREET TO THE BACK OF POST OFFICE RANK WORCESTER AND RETURN. OP.8247056. (2) MARY HARDING SCHOOL ID NO 1001225130000. (3) DISTRICT: WYNBERG. POSTAL ADDRESS: P O BOX 104, ATHLONE, ATHLONE, 7760. (4) NEW APPLICATION. (5) 1 X 37 PASSENGERS. (6) THE CONVEYANCE OF OTHER. (7) AUTHORITY: SCHOLAR TRANSPORT -----FROM PLACE OF BUSINESS IN ATHLONE COLLECT LEARNERS IN THEIR AREAS OF RESIDENCES IN ATHLONE, HANOVER PARK, MANNENBERG, VAHALA PARK, BONTEHEUWEL, GUGULETU, LANGA AND KHAYELITSHA AND DROP THEM AT MARY HARDING SCHOOL IN OLD KLIPFONTEIN ROAD ATHLONE. TIME-TABLE _____ MORNINGS PICK-UP 07:00 - 08:30AM AFTERNOON 14:15 - 15:30PM OP.8247057. (2) MARY HARDING SCHOOL ID NO 1001225130000. (3) DISTRICT: CAPE TOWN. POSTAL ADDRESS: P O BOX 104, ATHLONE, ATHLONE, 7760. (4) NEW APPLICATION. (5) 1 X 18 PASSENGERS. (6) THE CONVEYANCE OF OTHER. (7) AUTHORITY: SCHOLARS TRANSPORT FROM PLACE OF BUSINESS IN ATHLONE COLEECT LEARNERS IN THEIR AREAS OF RESIDENCES IN ATHLONE, HANOVER PARK, MANNENBERG, VAHALLA PARK, BONTEHEUWEL, GUGULETHU, LANGA AND KHAYELITSHA AND DROP THEM AT MARY HARDING SCHOOL IN OLD KLIPFONTEIN ROAD ATHLONE PICK UP 07H00 - 08H00 (MORNING) 14H15 - 15H30 (AFTERNOON) OP.8247058. (2) MARY HARDING SCHOOL ID NO 1001225130000. (3) DISTRICT: CAPE TOWN. POSTAL ADDRESS: P O BOX 104, ATHLONE, ATHLONE, 7760. (4) NEW APPLICATION. (5) 1 X 27 PASSENGERS. (6) THE CONVEYANCE OF OTHER. (7) AUTHORITY: SCHOLARS TRANSPORT _____ FROM PLACE OF BUSINESS IN ATHLONE COLEECT LEARNERS IN THEIR AREAS OF RESIDENCES IN ATHLONE, HANOVER PARK, MANNENBERG, VAHALLA PARK, BONTEHEUWEL, GUGULETHU, LANGA AND KHAYELITSHA AND DROP THEM AT MARY HARDING SCHOOL IN OLD KLIPFONTEIN ROAD ATHLONE PICK UP 07H00 - 08H00 (MORNING)

No. 35418 643

14H15 - 15H30 (AFTERNOON)

OP.8247060. (2) MARY HARDING SCHOOL ID NO 1001225130000. (3) DISTRICT: CAPE TOWN. POSTAL ADDRESS: P O BOX 104, ATHLONE, ATHLONE, 7760. (4) NEW APPLICATION. (5) 1 X 27 PASSENGERS. (6) THE CONVEYANCE OF OTHER. (7) AUTHORITY: SCHOLARS TRANSPORT -----FROM PLACE OF BUSINESS IN ATHLONE COLEECT LEARNERS IN THEIR AREAS OF RESIDENCES IN ATHLONE, HANOVER PARK, MANNENBERG, VAHALLA PARK, BONTEHEUWEL. GUGULETHU, LANGA AND KHAYELITSHA AND DROP THEM AT MARY HARDING SCHOOL IN OLD KLIPFONTEIN ROAD ATHLONE PICK UP 07H00 - 08H00 (MORNING) 14H15 - 15H30 (AFTERNOON) OP.8247063. (2) MARY HARDING SCHOOL ID NO 1001225130000. (3) DISTRICT: WYNBERG. POSTAL ADDRESS: P O BOX 104, ATHLONE, ATHLONE, 7760. (4) NEW APPLICATION. (5) 1 X 28 PASSENGERS. (6) THE CONVEYANCE OF OTHER. (7) AUTHORITY: LEARNERS TRANSPORT _____ FROM PLACE OF BUSINESS IN ATHLONE, PICK UP LEARNERS AT THEIR RESPECTIVE HOMES IN ATHLONE, HANOVER PARK, MANNENBERG, VAHALA PARK, BONTEHEUWEL, GUGULETHU, LANGA, KHAYELITSHA AND DROP THEM AT MARY HARDING SCHOOL IN OLD KLIPFONTEIN ROAD ATHLONE. TIME-TABLE _____ PICK-UP 07:00 - 08:30 AFTERNOON 14:15 - 15:30 OP.8247065. (2) MARY HARDING SCHOOL ID NO 1001225130000. (3) DISTRICT: WYNBERG. POSTAL ADDRESS: P O BOX 104, ATHLONE, ATHLONE, 7760. (4) NEW APPLICATION. (5) 1 X 23 PASSENGERS. (6) THE CONVEYANCE OF OTHER. (7) AUTHORITY: SCHOLAR TRANSPORT _____ FROM PLACE OF BUSINESS IN ATHLONE, PICK UP LEARNERS AT THEIR RESPECTIVE HOMES IN ATHLONE, HANOVER PARK, MANNENBERG, VAHALA PARK, BONTEHEUWEL, GUGULETHU, LANGA, KHAYELITSHA AND DROP THEM AT MARY HARDING SCHOOL IN OLD KLIPFONTEIN ROAD ATHLONE. TIME-TABLE _____ MORNINGS PICK UP: 07:00 - 08:30 AFTERNOON: 14:15 - 15:30 OP.8247066. (2) MARY HARDING SCHOOL ID NO 1001225130000. (3) DISTRICT: WYNBERG. POSTAL ADDRESS: P O BOX 104, ATHLONE, ATHLONE, 7760. (4) NEW APPLICATION. (5) 1 X 18 PASSENGERS. (6) THE CONVEYANCE OF OTHER. (7) AUTHORITY: SCHOLAR TRANSPORT _____ FROM PLACE OF BUSINESS IN ATHLONE COLLECT LEARNERS IN THEIR AREAS OF RESIDENCES IN ATHLONE, HANOVER PARK, MANNENBERG, VAHALA PARK, BONTEHEUWEL, GUGULETU, LANGA AND KHAYELITSHA AND DROP THEM AT MARY HARDING SCHOOL IN OLD KLIPFONTEIN ROAD ATHLONE.

TIME-TABLE _____ MORNINGS PICK-UP 07:00 - 08:30AM AFTERNOON 14:15 - 15:30PM OP.8247067. (2) MARY HARDING SCHOOL ID NO 1001225130000. (3) DISTRICT: WYNBERG. POSTAL ADDRESS: P O BOX 104, ATHLONE, ATHLONE, 7760. (4) NEW APPLICATION. (5) 1 X 14 PASSENGERS. (6) THE CONVEYANCE OF OTHER. (7) AUTHORITY: SCHOLAR TRANSPORT _____ FROM PLACE OF BUSINESS IN ATHLONE COLLECT LEARNERS IN THEIR AREAS OF RESIDENCES IN ATHLONE, HANOVER PARK, MANNENBERG, VAHALA PARK, BONTEHEUWEL. GUGULETU, LANGA AND KHAYELITSHA AND DROP THEM AT MARY HARDING SCHOOL IN OLD KLIPFONTEIN ROAD ATHLONE. TIME-TABLE _____ MORNINGS PICK-UP 07:00 - 08:30AM AFTERNOON 14:15 - 15:30PM OP.8247080. (2) HARTZENBERG WD ID NO 7608225213084. (3) DISTRICT: STRAND. POSTAL ADDRESS: 48 IRIS STRAAT, MACASSAR, STRAND, 7130. (4) NEW APPLICATION. (5) 1 X 15 PASSENGERS. (6) THE CONVEYANCE OF OTHER. (7) AUTHORITY: SCHOLAR SERVICE _____ LEARNERS FROM THEIR PLACE OF RESIDENCE SITUATED IN NEW MACASSAR, OLD MACASSAR AND MACASSAR VILLAGE TO THEIR RESPECTIVE SCHOOL AT FIRGROVE PRIMARY SCHOOL AND RETURN. TIMETABLE MORNING 06H30 - 08H00 AFTERNOON 12H00 - 15H00 OP.8247082. (2) CHRISTIANS ND ID NO 5510255103080. (3) DISTRICT: STRAND. POSTAL ADDRESS: 49 BELVEDERE STREET, MACASSAR, MACASSAR, 7134. (4) NEW APPLICATION. (5) 1 X 13 PASSENGERS. (6) THE CONVEYANCE OF OTHER. (7) AUTHORITY: SCHOLAR SERVICE _____ LEARNERS FROM THEIR PLACE OF RESIDENCES IN NEW MACASSAR, OLD MACASSAR AND MACASSAR VILLAGE TO THEIR RESPECTIVE SCHOOLS AT FIRGROVE PRIMARY SCHOOL AND ZANDVLIET PRIMARY AND RETURN. TIMETABLE MORNING 06H30 - 08H00 AFTERNOON 12H00 - 16H30 OP.8247085. (2) BOOYSEN W ID NO 5505125066087. (3) DISTRICT: STRAND. POSTAL ADDRESS: 11 SUNSET SINGEL, MCASSAR, STRAND, 7130. (4) NEW APPLICATION. (5) 1 X 14 PASSENGERS. (6) THE CONVEYANCE OF OTHER. (7) AUTHORITY: SCHOLAR SERVICE LEARNERS FROM THEIR RESPECTIVE ADDRESSES IN OLD MACASSAR, NEW MACASSAR AND MACASSAR VILLAGE TO OKLAHOMA STREET PRIMARY AND RETURN.

TIMETABLE MORNING 06H30 - 08H00 AFTERNOON 12H00 - 15H00 OP.8247086. (2) COLLINS MS ID NO 5208025192083. (3) DISTRICT: STRAND. POSTAL ADDRESS: 16 ANGELO STREET, MARVIN PARK, MACASSAR, 7130. (4) NEW APPLICATION. (5) 1 X 13 PASSENGERS. (6) THE CONVEYANCE OF OTHER. (7) AUTHORITY: SCHOLAR SERVICE _____ LEARNERS FROM THEIR PLACE OF RESIDENCES IN NEW MACASSAR, NEW MACASSAR VILLAGE AND OLD MACASSAR TO THEIR RESPECTIVE SCHOOL AT FIRGROVE PRIMARY SCHOOL AND RETURN. TIMETABLE MORNING 06H30 - 08H00 AFTERNOON 12H00 - 15H30 OP.8247090. (2) AMERICA WP ID NO 4909165140086. (3) DISTRICT: STRAND. POSTAL ADDRESS: 9 CHARLIE BROWN STREET, MACASSAR, STRAND, 7130. (4) NEW APPLICATION. (5) 1 X 14 PASSENGERS. (6) THE CONVEYANCE OF OTHER. (7) AUTHORITY: SCHOLAR SERVICE _____ LEARNERS FROM THEIR RESPECTIVE ADDRESSES IN OLD MACASSAR, NEW MACASSAR AND MACASSAR VILLAGE TO HELDERBERG GOLDEN SUNBEAMS, ST STEPHENS EARLY LEARNING CENTRE, SONSKYN PRE PRIMAY, BRIDGE PARK CENTRE, OKLAHOMA STREET PRIMARY AND RETURN. TIMETABLE MORNING 06H30 - 08H00 AFTERNOON 12H00 - 17H00 OP.8247114. (2) DUBE BONGANI B ID NO 7408315636082. (3) DISTRICT: KUILSRIVIER. POSTAL ADDRESS: 41 CARRICK STREET, HIGH BURRY PARK, KUILSRIVER, 7580. (4) NEW APPLICATION. (5) 1 X 14 PASSENGERS. (6) THE CONVEYANCE OF OTHER. (7) AUTHORITY: CHARTER SERVICE _____ FROM PICK UP POINTS FROM PLACE OF BUSINESS SITUATED IN HIGHBURY PARK, KUILS RIVER, IN A PICK UP RADIUS OF 20 KM TO POINTS WITHIN THE RSA AND RETURN ALONG THE SAME ROUTE. TOURIST SERVICE _____ FROM POINTS SIUTATED WITHIN A RADIUS OF 40KM FROM HOLDERS PLACE OF BUSINESS SITUATED AT 9 MILITARY RAOD, RETREAT TO POINTS SITUATED WIHTIN A RADIUS OF 100km AND RETURN ALONG THE SAME ROUTE. OP.8247115. (2) THE GREEN CAB ID NO 200901446307. (3) DISTRICT: WYNBERG. POSTAL ADDRESS: 8 TOLEDO CLOSE, CAPRICORN PARK, CAPRICORN DRVE, CAPE TOWN, 8000. (4) NEW APPLICATION. (5) 1 X 4 PASSENGERS. (6) THE CONVEYANCE OF OTHER. (7) AUTHORITY: CHARTER SERVICE _____ FROM POINTS SITUATED WITHIN A RADIUS OF 40KM FROM HOLDERS PLACE OF

BUSINESS SITUATED AT 9 MILITARY ROAD, RETREAT TO POINTS SITUATED WITHIN A RADIUS OF 100KM AND RETURN ALONG THE SAME ROUTE. TOURIST SERVICE _____ FROM POINTS SITUATED WITHIN A RADIUS OF 40KM FROM HOLDERS PLACE OF BUSINESS SITUATED AT 9 MILITARY ROAD, RETREAT TO POINTS SITUATED WITHIN RADIUS OF 100KM AND RETURN ALONG THE SAME ROUTE. OP.8247122. (2) BOKVELD BM BM ID NO 6005145644087. (3) DISTRICT: WYNBERG. POSTAL ADDRESS: Y535, SITE B, KHAYELITSHA, 7784. (4) NEW APPLICATION. (5) 1 X 22 PASSENGERS. (6) THE CONVEYANCE OF OTHER. (7) AUTHORITY: CHARTER SERVICE _____ FROM PICK UP POINTS WITHIN A RADIUS OF 20KM FORM PLACE OF BUSINESS SITUATED AT KHAYELITSHA TO PLACES WIHTIN THE RSA AND RETURN ALONG THE SAME ROUTE.

Printed by and obtainable from the Government Printer, Bosman Street, Private Bag X85, Pretoria, 0001 Publications: Tel: (012) 334-4508, 334-4509, 334-4510 Advertisements: Tel: (012) 334-4673, 334-4674, 334-4504 Subscriptions: Tel: (012) 334-4735, 334-4736, 334-4737 Cape Town Branch: Tel: (021) 465-7531 Gedruk deur en verkrygbaar by die Staatsdrukker, Bosmanstraat, Privaatsak X85, Pretoria, 0001 Publikasies: Tel: (012) 334-4508, 334-4509, 334-4510 Advertensies: Tel: (012) 334-4673, 334-4674, 334-4504 Subskripsies: Tel: (012) 334-4735, 334-4736, 334-4737 Kaapstad-tak: Tel: (021) 465-7531