

IMPORTANT NOTICE

The Government Printing Works will not be held responsible for faxed documents not received due to errors on the fax machine or faxes received which are unclear or incomplete. Please be advised that an "OK" slip, received from a fax machine, will not be accepted as proof that documents were received by the GPW for printing. If documents are faxed to the GPW it will be the sender's responsibility to phone and confirm that the documents were received in good order.

Furthermore the Government Printing Works will also not be held responsible for cancellations and amendments which have not been done on original documents received from clients.

CONTENTS				INHOUD			
No.		Page No.	Gazette No.	No.		adsy Io.	Koerant No.
Transpo	rt, Department of			Vervoer, Departeme	ent van		
	Cross Border Road Transport Agency: Applications for permits:			Oorgrensp permitte:	advervoeragentskap aansoek-		
	Menlyn	3	35484	Menlyn		3	35484
	Applications concerning Operating Licences:			Aansoeke	aangaande Bedryfslisensies:		
	Goodwood	446	35484	Goodwood		446	35484
	Johannesburg	12	35484	Johannesl	ourg	12	35484

CROSS-BORDER ROAD TRANSPORT AGENCY

APPLICATIONS FOR PERMITS

Particulars in respect of applications for permits as submitted to the Cross-Border Road Transport Agency, indicating, firstly, the reference number, and then-

- (i) the name of the applicant and the name of the applicant's representative, if applicable;
- (ii) the country of departure, destination and, where applicable, transit;
- (iii) the applicant's postal address or, in the case of a representative applying on behalf of the applicant, the representative's postal address;
- (iv) the number and type of vehicles, including the carrying capacity of each vehicle; and
- (v) a full route description

Particulars concerning any existing authorization of the applicant must be available for scrutiny at the offices of the Agency.

In terms of the regulation 3 of the Cross-Border Road Transport Regulations, 1998, if any interested party wants to object to an application being granted, he or she has to do so by putting the reasons therefor in writing and handing over five copies thereof personally, or by posting them by registered post, to the Regulatory Committee, and so handing over or posting one copy thereof to the applicant or his or her representative, within 21 days of the publication in the Gazette.

MENLYN

Address to which representations must be submitted:

The Chief Executive Officer, PO Box 560, Menlyn, 0063 and the respective applicant.

Full particulars in respect of each applicant are open to inspection at the Regulatory Committee, Glen Manor Office Block, Building No 3, Frikkie de Beer Street, Menlyn, Pretoria, 0063.

O.P. 585225(2) TRANSI- AFRICA TOURS AND TRUCKS CC I.N. 200807633123 (3) Regions: Republic of South Africa/Transit Zimbabwe/Transit Mozambique/Malawi (4) 48 KWEPPER ROAD KEMPTON PARK 1619(5) New Permit (6) 1 x 48 passenger Bus Passengers on a particular bus route and their personal effects from Fleet Africa Cross Border Bus Rank, Newtown in Johannesburg to the holder's depot in Blantyre, Malawi, turn into Mooi Street, onto the M1 North pass Pretoria, onto the N1 pass Polokwane (Pietersburg), continue on the N1 through the RSA/Zimbabwe Border at Beit Bridge Border Post through Zimbabwe pass Masvingo, Chitungwiza, Harare, Mutoko and Kotwa through the Zimbabwe/Mozambique border at Nyamapanda border post trough Mozambique to the Mozambique/Malawi Border at Zobue/Mwanza Border Post to Blantyre (Ice Cream Den Restaurant). Return via the same route in reverse. Subject to the condition that on the forward journey passengers will be picked up from Fleet Africa Cross Border Bus Rank, Newtown in Johannesburg and set down at Blantyre and that on the return journey passengers will be picked up from Blantyre and set down at Fleet Africa Cross Border Bus Rank, Newtown in Johannesburg. No intermediate passengers may be conveyed on the route. Time Table: Forward Journey: D 11:00 Johannesburg, Fleet Africa Cross Border Bus Rank A 15:30 Polokwane, Caltex Garage D 15:45 Polokwane, Caltex Garage A 16:45 Louis Trichardt D 16:50 Louis Trichardt S 18:00 Musina Engine Garage D 18:15 Musina Engine Garage A 18:30 Beit Bridge Border Post D 20:45 Beit Bridge Border Post S 23:30 Masvingo Caltex Garage D 23:45 Masvingo Caltex Garage A 02:15 Harare Total Garage D 02:30 Harare Total Garage A 05:30 Nyamapanda Border Post A 07:00 Cochemane D 07:15 Cochemane A 09:15 Tete A 11:30 Zobue/Mwanza Border Post D 15:15 Zobue/Mwanza Border Post A 16:30 Blantyre Ice Cream Den Return Journey: D 09:00 Blantyre Ice Cream Den A 11:00 Mwanza Border Post D 11:30 Mwanza Border Post A 12:15 Zobue Border Post D 04:00 Tete A 16:15 Cochemane A 17:00 Nyamapanda Border Post D 17:15 Nyamapanda Border Post S 19:00 Harare Total Garage D 19:15 Harare Total Garage A 03:45 Beit Bridge Border Post D 05:45 Beit Bridge Border Post A 07:00 Musina A 10:00 Louis Trichardt A 18:00 Johannesburg, Fleet Africa Cross Border Bus Rank

0.P. 585423(2) ZWANE D M I.N. 7306067127088(3) Regions: Republic of South Africa/Zimbabwe (4) C/O MOGALE CITY CROSS BORDER TRANSPORT ASSOCIATION P O BOX 9481 TOEKOMRUS 1739(5) New Permit (6) 1 x 15 passenger Micro bus (7) Route 1: Taxi Passengers and their personal effects from Mogale City Krugersdorp Station Taxi Rank into Market Street, turn right into Luipaard Street, turn left onto R28, onto N14, pass Muldersdrift, onto N1 pass Pretoria Naboomspruit, Potgietersrus, Pietersburg, Louis Trichardt and Musina to RSA/ZIMBABWE Border at Beit Bridge border post, onto A4 pass Bubi, Rutenga, Ngundu to Masvingo Taxi Rank. Return via the same route in reverse. Subject to the condition that on the forward journey passengers may be picked up from Mogale City Krugersdorp Station Taxi Rank and set down at Masvingo Taxi Rank in Zimbabwe and that on the return journey passengers may be picked up from Masvingo Taxi Rank in Zimbabwe and set down at Mogale City Krugersdorp Station Taxi Rank No intermediate passengers may be conveyed on the route. Route 2: Taxi Passengers and their personal effects from Mogale City Krugersdorp Station Taxi Rank into Market Street, turn right into Luipaard Street, turn left onto R28, onto N14, pass Muldersdrift, onto N1, pass Pretoria, Naboomspruit, Potgietersrus, Pietersburg, Louis Trichardt and Musina to RSA/ZIMBABWE Border at Beit Bridge border post, onto A4 pass Bubi, Rutenga, Ngundu and Masvingo, turn right onto A9 pass Nyika, Birchenough Bridge to Mutare at Muzviti Taxi Rank. Return via the same route in reverse. Subject to the condition that on the forward journey passengers may be picked up from Mogale City Krugersdorp Station Taxi Rank and set down at Muzviti Taxi Rank, Mutare in Zimbabwe and that on the return journey passengers may be picked up from Muzviti Taxi Rank, Mutare in Zimbabwe and set down at Mogale City Krugersdorp Station Taxi Rank No intermediate passengers may be conveyed on the route. Route 3: Taxi Passengers and their personal effects from Mogale City Krugersdorp Station Taxi Rank into Market Street, turn right into Luipaard Street, turn left onto R28, onto N14, pass Muldersdrift, onto N1, pass Pretoria, Naboomspruit, Potgietersrus, Pietersburg, Louis Trichardt and Musina to RSA/ZIMBABWE Border at Beit Bridge border post, onto A4 pass Bubi, Rutenga, Ngundu, Masvingo, Mvuma, turn left onto A17 pass Gweru, turn right onto A5, Kwekwe to Kadoma Taxi Rank. Return via the same route in reverse. Subject to the condition that on the forward journey passengers may be picked up from Mogale City Krugersdorp Station Taxi Rank and set down at Kadoma Taxi Rank, in Zimbabwe and that on the return journey passengers may be picked up from Kadoma Taxi Rank in Zimbabwe and set down at Mogale City Krugersdorp Station Taxi Rank No intermediate passengers may be conveyed on the route. **Route 4:** Taxi Passengers and their personal effects from Mogale City Krugersdorp Station Taxi Rank into Market Street, turn right into Luipaard Street, turn left onto R28, onto N14, pass Muldersdrift, onto N1, pass Pretoria, Naboomspruit, Potgietersrus, Pietersburg, Louis Trichardt and Musina to RSA/ZIMBABWE Border at Beit Bridge border post, onto A4 pass Bubi, Rutenga, Ngundu, Masvingo, Mvuma, Chivhu and Beatrice to Harare Taxi Rank. Return via the same route in reverse. Subject to the condition that on the forward journey passengers may be picked up from Mogale City Krugersdorp Station Taxi Rank and set down at Harare Taxi Rank, in Zimbabwe and that on the return journey passengers may be picked up from Harare Taxi Rank in Zimbabwe and set down at Mogale City Krugersdorp Station Taxi Rank N0 intermediate passengers may be conveyed on the route.

O.P. 585515(2) MASSINGA A A I.N. 5010025713185(3) Regions: Republic of South Africa/Mozambique (4) C/O IVORY PARK TAXI ASSOCIATION P O BOX 4693 HALFWAY HOUSE 1685 (5) **New Permit** (6) 1 x 15 passenger Micro bus (7) Taxi passengers and their personal effects from Ivory Park Taxi Rank, Umnotho Crescent into Kilomero Street, right into Semo Molelo Drive join the R25 pass Babsfontein, turn right onto R50, turn left onto the N12, join N4 at Witbank pass Middelburg, Belfast, Machadodorp, Waterval Boven, Ngodwana, Nelspruit, Kaapmuiden, Malelane and Komatipoort through the RSA/Mozambique border at Lebombo/Ressano Garcia border post onto the EN4 pass Ressano Garcia, Moamba, Matola, Maputo, Macia, Gaza, Xai - Xai, Zavala and Maxixe to Massinga Taxi Rank in Mozambique. Return via the same route in reverse. Subject to the condition that on the forward journey passengers may only be picked up from Ivory Park Taxi Rank in Mozambique and that on the return journey passengers may be picked up only from Massinga Taxi Rank in Mozambique and set down at Ivory Park Taxi Rank in Mozambique passengers may be conveyed on the route.

O.P. 585516(2) MDLETSHE F P I.N. 6102285465082(3) Regions: Republic of South Africa/Botswana (4) C/O JOHANNESBURG BOTSWANA LONG DISTANCE TAXI ASSOCIATION PO BOX 144 DIEPKLOOF 1864 (5) **New Permit** (6) 2 x 22 passenger Midi-Bus (7) Taxi passengers and their personal effects from Park Station Taxi Rank, Johannesburg pass Magaliesburg, Koster and Zeerust through the RSA/Botswana border at Kopfontein/Tlokweng border post to Gaborone Station Taxi Rank, Gaborone. Taxi passengers and their personal effects from Gaborone Station Taxi Rank, Gaborone through the RSA/Botswana border at Kopfontein/Tlokweng border post post pass Zeerust, Koster and Magaliesburg to the Park Station Taxi Rank, Johannesburg. Subject to the condition that on the forward journey passengers will be picked up from Park Station Taxi Rank in Johannesburg and set down at Gaborone Station Taxi Rank in Botswana and that on the return journey passengers will be picked up from Gaborone Station Taxi Rank in Taxi Rank in Botswana and set down at Park Station Taxi Rank in Johannesburg. No intermediate passengers may be conveyed on the route.

O.P. 585587(2) MASSINGA A A I.N. 5010025713185(3) Regions: Republic of South Africa/Mozambique (4) C/O IVORY PARK TAXI ASSOCIATION P O BOX 4693 HALFWAY HOUSE 1685 (5) **New Permit** (6) 1 x 35 passenger Bus (Single Deck)(7) Taxi passengers and their personal effects from Ivory Park Taxi Rank, Umnotho Crescent into Kilomero Street, right into Semo Molelo Drive join the R25 pass Babsfontein, turn right onto R50, turn left onto the N12, join N4 at Witbank pass Middelburg, Belfast, Machadodorp, Waterval Boven, Ngodwana, Nelspruit, Kaapmuiden, Malelane and Komatipoort through the RSA/Mozambique border at Lebombo/Ressano Garcia border post onto the EN4 pass Ressano Garcia, Moamba, Matola, Maputo, Macia, Gaza, Xai - Xai, Zavala and Maxixe to Massinga Taxi Rank in Mozambique. Return via the same route in reverse. Subject to the condition that on the forward journey passengers may only be picked up from Ivory Park Taxi Rank and set down at Massinga Taxi Rank in Mozambique and that on the return journey park Taxi Rank. No intermediate passengers may be conveyed on the route.

O.P. 585688(2) MASIMULA HK I.N. 6011015571087 (3) Regions: Republic of South Africa/Swaziland (4) C/O PRETORIA UNITED LONG DISTANCE TAXI ORGANISATION P O BOX 24596 INNESDALE GEZINA 0186(5) New Permit (6) 1 x 16 passenger Micro bus(7) Taxi passengers and their personal effects from Dr Savage Street Taxi Rank in Pretoria Central, proceed into Prinsloo Street, turn left into Schoeman Street, join the N4, pass Bronkhorstspruit, Witbank, Middelburg, Wonderfontein, turn right pass Carolina and Lochiel to the RSA/Swaziland border at the Oshoek border post to Manzini Taxi Rank. Return via the same route in reverse. Subject to the condition that on the forward journey passengers will be picked up from Dr Savage Street Taxi Rank in Pretoria and set down at Manzini Taxi Rank and that on the return journey passengers will be picked up from Manzini Rank in Pretoria. No intermediate passengers may be conveyed on the route.

O.P. 585690(2) SKOSANA JL I.N. 7312215351083(3) Regions: Republic of South Africa/Swaziland (4) C/O PRETORIA UNITED LONG DISTANCE TAXI ORGANISATION PO BOX 24596 INNESDALE 0031(5) New **Permit** (6) 1 x 16 passenger Micro bus (7) Taxi passengers and their personal effects from Dr Savage Taxi Rank in Pretoria Central, proceed to Prinsloo Street, turn left into Schoeman Street, join the N4, pass Bronkhorstspruit, Witbank, Middelburg, Wonderfontein, turn right

pass Carolina and Lochiel to the RSA/Swaziland border at the Oshoek border post to Manzini Taxi Rank. Return via the same route in reverse. Subject to the condition that on the forward journey passengers will be picked up from Dr Savage Taxi Rank in Pretoria and set down at Manzini Taxi Rank and that on the return journey passengers will be picked up from Manzini Rank in Swaziland and set down at the Dr Savage Taxi Rank in Pretoria. No intermediate passengers may be conveyed on the route.

O.P. 585710(2) SELEKE TJ I.N. 8807296112089(3) Regions: Republic of South Africa/Mozambique (4) C/O RUNGULANI-SALANI GAZA LONG DISTANCE TAXI ASSOCIATION (5) **New Permit** (6) 1 x 15 passenger Micro bus (7) Taxi passengers and their personal effects from Mogwase Taxi Rank in Rustenburg, left into Station Road, left into President Avenue, Mabelapodi, Sun Village, onto R556, left onto N4, right onto N1, left onto N4 pass Bronkhorstspruit, Witbank, Middelburg, Watervalboven, Ngodwana, Nelspruit, Kaapmuiden, Malelane, Hectorspruit and Komatipoort through the RSA/Mozambique border at Lebombo/Ressano Garcia border post, onto EN4, pass Maputo, Marraquene, Manhica, Palmeira, Macia, Xai-Xai, Nhamvila, Nhamvila, Marombene, Madendere, Zandamela, Zavala, Chibuto, Inharrime, Nhaokovonko, Inhambane, Maxixe and Marombene to Massinga Taxi Rank in Mozambique. Return via the same route in reverse. Subject to the condition that on the forward journey passengers may only be picked up from Mogwase Taxi Rank in Rank and set down at Mogwase Taxi Rank, Rustenburg. No intermediate passengers may be conveyed on the route.

O.P. 585804(2) SUNWAY SAFARIS CC I.N. 943921723(3) Regions: Republic of South Africa - Tourism (4) PO BOX 2807 SUNNING HILL 2157(5) New Permit (6) 2 x 17 passenger Midi-Bus (7) BOTSWANA: Tourists and their personal effects touring or transiting through the Republic of Botswana. 1. From a point within the Republic of South Africa touring or transiting the Republic of Botswana via the RSA/Botswana border post at: a) Ramatlabama or: b) Kopfontein, c) Skilpadshek, d) Grobler's Bridge, e) Stockpoort and f) Pontdrift 2. From a point within the Republic of Botswana to a point within the Republic of South Africa via the Botswana/RSA border post at: a) Pontdrift or: b) Marin's Drift c) Parr's Halt d) Tlokweng, e) Pioneer Gate and f) Ramatlabama. **LESOTHO**: Tourists and their personal effects on tours into the Kingdom of Lesotho: 1. From a point within the Republic of South Africa touring the Kingdom of Lesotho via the RSA/Lesotho border post at: a) Caledonspoort or: b) Ficksburg Bridge, c) Maseru Bridge, d) Van Rooyen's Gate and e) Qacha's Nek f) Ramatseliso's Gate g) Tele Bridge h) Sephapu's Gate i) Peka Bridge j) Monontsa's Pass k) Sanipass l) Ongeluksnek and m) Bushman's Nek 2. From a point within the Kingdom of Lesotho to a point within the Republic of South Africa via the Lesotho/RSA border post at: a) Caledonspoort or: b) Maputsoe, c) Maseru Bridge, d) Makhaleng Bridge e) Qacha's Nek f) Ramatseliso's Gate g) Tele Bridge h) Sephapu's Gate i) Peka Bridge j) Monontsa's Pass k) Sanipass l) Ongeluksnek and m) Nkonkoana. NAMIBIA: Tourists and their personal effects touring or transiting through the Republic of Namibia. 1. From a point within the Republic of South Africa touring or transiting the Republic of Namibia via the RSA/Namibia border post at: a) Vioolsdrift or b) Onseepkans and c) Nakop d) Rietfontein/Klein Menasse or the RSA/Botswana border gate at d) Ramatlabama or: e) Skilpadshek, f) Kopfontein and g) Grobler's Bridge in transit or touring through the Republic of Botswana to the Botswana/Namibia border post at h) Buitepos or: i) Mohembo and j) Ngoma i) Mata-Mata 2. From a point within the Republic of Namibia to a point within the Republic of South Africa via the Namibia/RSA border post at: a) Noordoewer or: b) Vioolsdrift or c) Ariamsvlei d) Rietfontein/Klein Menasse, or the Namibia/Botswana border gate at: e) Buitepos, f) Mohembo g) Mata-Mata and h) Ngoma touring or transiting through the Republic of Botswana to the Botswana/RSA border post at i) Ramatlabama or: j) Pioneers Gate, k) Tlokweng and l) Martin's Drift. SWAZILAND: Tourists and their personal effects touring or transiting through the Kingdom of Swaziland: 1. From a point within the Republic of South Africa touring or transiting within the Kingdom of Swaziland via the RSA/Swaziland border post at: a) Border Gate or: b) Jeppe's Reef, c) Josefsdal, d) Oshoek, e) Nerston, f) Houtkop g) Mahamba and h) Golela or the Swaziland/Mozambique border at i) Mhlumeni or j) Namaacha. 2. From a point within the Kingdom or Swaziland to a point within the Republic of South Africa via the Swaziland/RSA border post at: a) Mananga or: b) Matsamo, c) Bulembu, d) Ngwenya, e) Sandlane, f) Sicunusa, g) Mahamba and h) Lavumisa or the Mozambique/Swaziland border at i) Goba Fronteira or j) Lomahasha. ZIMBABWE: Tourists and their personal effects on tours into or through Zimbabwe: 1. From a point situated within the Republic of South Africa touring or transiting the Republic of Zimbabwe via the RSA/Zimbabwe border post at: a) Beit Bridge or the RSA/Botswana border post at: b) Ramatlabama or: c) Skilpadshek, d) Kopfontein, e) Grobler's Bridge, f) Stockpoort and g) Pontdrift touring or transiting through the Republic of Botswana to the Botswana/Zimbabwe border post at h) Kazungula or i) Plumtree or through the Zimbabwe/Mozambique border post at j) Mutare or: k) Mt Selinda, l) Nyama-Panda 2. From a point within the Republic of Zimbabwe touring or transiting within the Republic of South Africa, via the Zimbabwe/RSA border post at a) Beit Bridge, or the Zimbabwe/Botswana border post at b) Plumtree or c) Kazungula, touring or transiting through the Republic of Botswana to the Botswana/RSA border at: d) Pontdrift or: e) Martin's Drift, f) Parr's Halt, g) Tlokweng, h) Pioneer Gate and i) Ramatlabama or the Zimbabwe/Mozambique border post at j) Machipanda or: k) Espungabera, 1) Cochemane. MOZAMBIQUE: Tourists and their personal effects on tours into or through the Republic of Mozambique: 1. From a point within the Republic of South Africa touring or transiting within the Republic of Mozambique via the RSA/Mozambique border post at a) Lebombo or the RSA/Swaziland border post at: b) Golela or: c) Mahamba, d) Nerston, e) Oshoek, f) Josefsdal and g) Jeppe's Reef touring or transiting through the Kingdom of

Swaziland/Mozambique border Swaziland to the at h) Lomahasha or through the Mozambique/Zimbabwe border at: i) Mutare or j) Mt Selinda and k) Nyama-panda. 2. From a point situated within the Republic of Mozambique to a point within the Republic of South Africa via the Mozambique/RSA border post at: a) Ressano Garcia or the Mozambique/Swaziland border at b) Namaacha touring or transiting through the Kingdom of Swaziland to the Swaziland/RSA border at: c) Lavumisa or: d) Mahamba, e) Sandlane, f) Ngwenya, g) Bulembu and h) Matsamo or through the Mozambique/Zimbabwe border post at: i) Mutare or: j) Espungabera and k) Cochemane. ZAMBIA: Tourists and their personal effects on tours into and through the Republic of Zambia. 1. From a point within the Republic of South Africa touring or transiting within the Republic of Zambia via the RSA/Zimbabwe border at: a) Beit Bridge, touring or transiting through Zimbabwe to the Zimbabwe/Zambia border post at: b) Chirundu or: c) Kariba, d) Kazungula and e) Victoria Falls, or via the RSA/Botswana border post at: f) Ramatlabama or: g) Skilpadshek, h) Kopfontein, i) Grobler's Bridge, j) Stockpoort and k) Pontdrift touring or transiting through the Republic of Botswana to the Botswana/Zambia border at: 1) Kazungula, or through the Botswana/Zimbabwe border post at: m) Kazungula Road or: n) Padamatenga and o) Plumtree. 2. From a point within the Republic of Zambia to a point within the Republic of South Africa via the Zambia/Zimbabwe border post at: a) Chirundu or: b) Siavonga, c) Livingstone and d) Kazungula in transit or touring through the Republic of Zimbabwe to the Zimbabwe/RSA border post at: e) Beit Bridge, or in transit or touring through the Republic of Zimbabwe to the Zimbabwe/Botswana border post at: f) Ramokawebana or: g) Padamatenga and h) Kazungula Road, in transit or touring through the Republic of Botswana to the Botswana/RSA border post at: i) Pontdrift or: j) Martin's Drift, k) Parr's halt, l) Tlokweng, m) Pioneer Gate and n) Ramatlabama or through the Zambia/Botswana border post at: o) Kazungula Ferry. MALAWI: Tourists and their personal effects touring or transiting through the Republic of Malawi. 1. From a point within the Republic of South Africa to a point within the Republic of Malawi via the RSA/Zimbabwe border at a) Beit Bridge in transit or touring through Zimbabwe to the Zimbabwe/Mozambique border at: b) Nyamapanda or: c) Mt Selinda d) Mutare and e) Sango, in transit or touring through Mozambique to the Mozambique/Malawi border at: f) Zobue or: g) Milange, h) Ulongwe and i) Mandimba, or from a point within the RSA to the RSA/Mozambique border post at: j) Lebombo touring or transiting through Mozambique to the Mozambique/Malawi border post at: k) Zobue, or to the RSA/Swaziland border post at: l) Border Gate or: m) Jeppe's Reef, n) Josefsdal, o) Oshoek, p) Nerston q) Mahamba or r) Golela touring or transiting through Swaziland to the Swaziland/Mozambique border post at: s) Lomahasha or t) Goba Fronteira in transit to the Mozambique/Malawi border post at u) Zobue. 2. From a point within the Republic of Malawi to a point within the Republic of South Africa via the Malawi/Mozambique border post at: a) Mwanza, touring or transiting Mozambique to the Mozambique/RSA border post at: b) Ressano Garcia, touring or transiting Mozambique to the Mozambique/Zimbabwe border post at c) Cochemane or: d) Chicualacuala, e) Espungabera and f) Machipanda, touring or transiting Zimbabwe to the Zimbabwe/RSA border at g) Beit Bridge or from Mwanza to the Mozambique/Swaziland border post at h) Lomahasha or i) Mhlumeni, touring or transiting Swaziland to the Swaziland/RSA border post at: j) Mananga or: k) Matsamo, l) Bulembu, m) Ngwenya, n) Sandlane, o) Mahamba and p) Lavumisa. NOTE: Subject to the condition that no scheduled inter-city or inter-town services may be operated in terms of this permit.

O.P. 585940(2) CHRIS LE ROUX TOERE BK T/A CHRIS LE ROUX TOERE I.N. 973195123 (3) Regions: Republic of South Africa - Tourism (4) PO BOX 83516 DOORNPOORT 0017 (5) New Permit (6) 1 x 22 passenger Midi-Bus (7) BOTSWANA: Tourists and their personal effects touring or transiting through the Republic of Botswana. 1. From a point within the Republic of South Africa touring or transiting the Republic of Botswana via the RSA/Botswana border post at: a) Ramatlabama or: b) Kopfontein, c) Skilpadshek, d) Grobler's Bridge, e) Stockpoort and f) Pontdrift 2. From a point within the Republic of Botswana to a point within the Republic of South Africa via the Botswana/RSA border post at: a) Pontdrift or: b) Marin's Drift c) Parr's Halt d) Tlokweng, e) Pioneer Gate and f) Ramatlabama. LESOTHO: Tourists and their personal effects on tours into the Kingdom of Lesotho: 1. From a point within the Republic of South Africa touring the Kingdom of Lesotho via the RSA/Lesotho border post at: a) Caledonspoort or: b) Ficksburg Bridge, c) Maseru Bridge, d) Van Rooyen's Gate and e) Qacha's Nek f) Ramatseliso's Gate g) Tele Bridge h) Sephapu's Gate i) Peka Bridge j) Monontsa's Pass k) Sanipass l) Ongeluksnek and m) Bushman's Nek 2. From a point within the Kingdom of Lesotho to a point within the Republic of South Africa via the Lesotho/RSA border post at: a) Caledonspoort or: b) Maputsoe, c) Maseru Bridge, d) Makhaleng Bridge e) Qacha's Nek f) Ramatseliso's Gate g) Tele Bridge h) Sephapu's Gate i) Peka Bridge j) Monontsa's Pass k) Sanipass l) Ongeluksnek and m) Nkonkoana. NAMIBIA: Tourists and their personal effects touring or transiting through the Republic of Namibia. 1. From a point within the Republic of South Africa touring or transiting the Republic of Namibia via the RSA/Namibia border post at: a) Vioolsdrift or b) Onseepkans and c) Nakop d) Rietfontein/Klein Menasse or the RSA/Botswana border gate at d) Ramatlabama or: e) Skilpadshek, f) Kopfontein and g) Grobler's Bridge in transit or touring through the Republic of Botswana to the Botswana/Namibia border post at h) Buitepos or: i) Mohembo and j) Ngoma i) Mata-Mata 2. From a point within the Republic of Namibia to a point within the Republic of South Africa via the Namibia/RSA border post at: a) Noordoewer or: b) Vioolsdrift or c) Ariamsvlei d) Rietfontein/Klein Menasse, or the Namibia/Botswana border gate at: e) Buitepos, f) Mohembo g) Mata-Mata and h) Ngoma touring or transiting through the Republic of Botswana to the Botswana/RSA border post at i) Ramatlabama or: j) Pioneers Gate, k) Tlokweng and l) Martin's Drift. SWAZILAND: Tourists and their personal effects touring or transiting through the Kingdom of Swaziland: 1. From a point within the Republic of South Africa touring or transiting within the Kingdom of Swaziland via the RSA/Swaziland border post at: a) Border

Gate or: b) Jeppe's Reef, c) Josefsdal, d) Oshoek, e) Nerston, f) Houtkop g) Mahamba and h) Golela or the Swaziland/Mozambique border at i) Mhlumeni or j) Namaacha. 2. From a point within the Kingdom or Swaziland to a point within the Republic of South Africa via the Swaziland/RSA border post at: a) Mananga or: b) Matsamo, c) Bulembu, d) Ngwenya, e) Sandlane, f) Sicunusa, g) Mahamba and h) Lavumisa or the Mozambique/Swaziland border at i) Goba Fronteira or j) Lomahasha. **ZIMBABWE:** Tourists and their personal effects on tours into or through Zimbabwe: 1. From a point situated within the Republic of South Africa touring or transiting the Republic of Zimbabwe via the RSA/Zimbabwe border post at: a) Beit Bridge or the RSA/Botswana border post at: b) Ramatlabama or: c) Skilpadshek, d) Kopfontein, e) Grobler's Bridge, f) Stockpoort and g) Pontdrift touring or transiting through the Republic of Botswana to the Botswana/Zimbabwe border post at h) Kazungula or i) Plumtree or through the Zimbabwe/Mozambique border post at j) Mutare or: k) Mt Selinda, l) Nyama-Panda 2. From a point within the Republic of Zimbabwe touring or transiting within the Republic of South Africa, via the Zimbabwe/RSA border post at a) Beit Bridge, or the Zimbabwe/Botswana border post at b) Plumtree or c) Kazungula, touring or transiting through the Republic of Botswana to the Botswana/RSA border at: d) Pontdrift or: e) Martin's Drift, f) Parr's Halt, g) Tlokweng, h) Pioneer Gate and i) Ramatlabama or the Zimbabwe/Mozambique border post at j) Machipanda or: k) Espungabera, 1) Cochemane. MOZAMBIQUE: Tourists and their personal effects on tours into or through the Republic of Mozambique: 1. From a point within the Republic of South Africa touring or transiting within the Republic of Mozambique via the RSA/Mozambique border post at a) Lebombo or the RSA/Swaziland border post at: b) Golela or: c) Mahamba, d) Nerston, e) Oshoek, f) Josefsdal and g) Jeppe's Reef touring or transiting through the Kingdom of Swaziland to the Swaziland/Mozambique border at h) Lomahasha or through the Mozambique/Zimbabwe border at: i) Mutare or j) Mt Selinda and k) Nyama-panda. 2. From a point situated within the Republic of Mozambique to a point within the Republic of South Africa via the Mozambique/RSA border post at: a) Ressano Garcia or the Mozambique/Swaziland border at b) Namaacha touring or transiting through the Kingdom of Swaziland to the Swaziland/RSA border at: c) Lavumisa or: d) Mahamba, e) Sandlane, f) Ngwenya, g) Bulembu and h) Matsamo or through the Mozambique/Zimbabwe border post at: i) Mutare or: j) Espungabera and k) Cochemane. ZAMBIA: Tourists and their personal effects on tours into and through the Republic of Zambia. 1. From a point within the Republic of South Africa touring or transiting within the Republic of Zambia via the RSA/Zimbabwe border at: a) Beit Bridge, touring or transiting through Zimbabwe to the Zimbabwe/Zambia border post at: b) Chirundu or: c) Kariba, d) Kazungula and e) Victoria Falls, or via the RSA/Botswana border post at: f) Ramatlabama or: g) Skilpadshek, h) Kopfontein, i) Grobler's Bridge, j) Stockpoort and k) Pontdrift touring or transiting through the Republic of Botswana to the Botswana/Zambia border at: 1) Kazungula, or through the Botswana/Zimbabwe border post at: m) Kazungula Road or: n) Padamatenga and o) Plumtree. 2. From a point within the Republic of Zambia to a point within the Republic of South Africa via the Zambia/Zimbabwe border post at: a) Chirundu or: b) Siavonga, c) Livingstone and d) Kazungula in transit or touring through the Republic of Zimbabwe to the Zimbabwe/RSA border post at: e) Beit Bridge, or in transit or touring through the Republic of Zimbabwe to the Zimbabwe/Botswana border post at: f) Ramokawebana or: g) Padamatenga and h) Kazungula Road, in transit or touring through the Republic of Botswana to the Botswana/RSA border post at: i) Pontdrift or: j) Martin's Drift, k) Parr's halt, l) Tlokweng, m) Pioneer Gate and n) Ramatlabama or through the Zambia/Botswana border post at: o) Kazungula Ferry. MALAWI: Tourists and their personal effects touring or transiting through the Republic of Malawi. 1. From a point within the Republic of South Africa to a point within the Republic of Malawi via the RSA/Zimbabwe border at a) Beit Bridge in transit or touring through Zimbabwe to the Zimbabwe/Mozambique border at: b) Nyamapanda or: c) Mt Selinda d) Mutare and e) Sango, in transit or touring through Mozambique to the Mozambique/Malawi border at: f) Zobue or: g) Milange, h) Ulongwe and i) Mandimba, or from a point within the RSA to the RSA/Mozambique border post at: j) Lebombo touring or transiting through Mozambique to the Mozambique/Malawi border post at: k) Zobue, or to the RSA/Swaziland border post at: l) Border Gate or: m) Jeppe's Reef, n) Josefsdal, o) Oshoek, p) Nerston q) Mahamba or r) Golela touring or transiting through Swaziland to the Swaziland/Mozambique border post at: s) Lomahasha or t) Goba Fronteira in transit to the Mozambique/Malawi border post at u) Zobue. 2. From a point within the Republic of Malawi to a point within the Republic of South Africa via the Malawi/Mozambique border post at: a) Mwanza, touring or transiting Mozambique to the Mozambique/RSA border post at: b) Ressano Garcia, touring or transiting Mozambique to the Mozambique/Zimbabwe border post at c) Cochemane or: d) Chicualacuala, e) Espungabera and f) Machipanda, touring or transiting Zimbabwe to the Zimbabwe/RSA border at g) Beit Bridge or from Mwanza to the Mozambique/Swaziland border post at h) Lomahasha or i) Mhlumeni, touring or transiting Swaziland to the Swaziland/RSA border post at: j) Mananga or: k) Matsamo, l) Bulembu, m) Ngwenya, n) Sandlane, o) Mahamba and p) Lavumisa. NOTE: Subject to the condition that no scheduled inter-city or inter-town services may be operated in terms of this permit.

O.P. 585964(2) CHAMO V A I.N. 7406256220189(3) Regions: Republic of South Africa/Mozambique (4) GREATER KRUGERSDORP TAXI ASSOCIATION 1329 ROBIN STREET SWANNEVILLE KGUGERSDORP 1739 (5) New Permit (6) 1 x 15 passenger Micro bus (7) Taxi passengers and their personal effects from Leratong Taxi Rank, Mogale City, into Adcock Street, left onto R41, onto the M2, onto the N12 pass Benoni, Boksburg and at Witbank join the N4 pass Middelburg, Machadodorp, into Louis Trichardt Street, Nelspruit, onto the N4 pass Kaapmuiden, Malelane, Hectorspruit and Komatipoort to the RSA/Mozambique Border at Lebombo Border Post onto the EN4 pass Maputo onto the EN1 pass Macia, Chokwe and Chibuto to Xai-Xai Taxi Rank. Return via the same route in reverse. Subject to the condition that on the forward journey passengers may only be picked up from Leratong Taxi Rank, Mogale City and set down at Xai-Xai Taxi Rank and that on the return journey passengers may only be picked up from Xai-Xai Taxi Rank and set down at Leratong Taxi Rank, Mogale City. No intermediate passengers may be conveyed on the route.

O.P. 586130(2) NYONI KAYIPHUMULI TOURS AND TRAVEL I.N. 201101268223(3) Regions: Republic of South Africa - Tourism (4) 995 EXT 1 BOHLOKONG BETHLEHEM 9702(5) New Permit (6) 1 x 15 passenger Micro bus (7) BOTSWANA: Tourists and their personal effects touring or transiting through the Republic of Botswana. 1. From a point within the Republic of South Africa touring or transiting the Republic of Botswana via the RSA/Botswana border post at: a) Ramatlabama or: b) Kopfontein, c) Skilpadshek, d) Grobler's Bridge, e) Stockpoort and f) Pontdrift 2. From a point within the Republic of Botswana to a point within the Republic of South Africa via the Botswana/RSA border post at: a) Pontdrift or: b) Marin's Drift c) Parr's Halt d) Tlokweng, e) Pioneer Gate and f) Ramatlabama. LESOTHO: Tourists and their personal effects on tours into the Kingdom of Lesotho: 1. From a point within the Republic of South Africa touring the Kingdom of Lesotho via the RSA/Lesotho border post at: a) Caledonspoort or: b) Ficksburg Bridge, c) Maseru Bridge, d) Van Rooyen's Gate and e) Qacha's Nek f) Ramatseliso's Gate g) Tele Bridge h) Sephapu's Gate i) Peka Bridge j) Monontsa's Pass k) Sanipass l) Ongeluksnek and m) Bushman's Nek 2. From a point within the Kingdom of Lesotho to a point within the Republic of South Africa via the Lesotho/RSA border post at: a) Caledonspoort or: b) Maputsoe, c) Maseru Bridge, d) Makhaleng Bridge e) Qacha's Nek f) Ramatseliso's Gate g) Tele Bridge h) Sephapu's Gate i) Peka Bridge j) Monontsa's Pass k) Sanipass l) Ongeluksnek and m) Nkonkoana. NAMIBIA: Tourists and their personal effects touring or transiting through the Republic of Namibia. 1. From a point within the Republic of South Africa touring or transiting the Republic of Namibia via the RSA/Namibia border post at: a) Vioolsdrift or b) Onseepkans and c) Nakop d) Rietfontein/Klein Menasse or the RSA/Botswana border gate at d) Ramatlabama or: e) Skilpadshek, f) Kopfontein and g) Grobler's Bridge in transit or touring through the Republic of Botswana to the Botswana/Namibia border post at h) Buitepos or: i) Mohembo and j) Ngoma i) Mata-Mata 2. From a point within the Republic of Namibia to a point within the Republic of South Africa via the Namibia/RSA border post at: a) Noordoewer or: b) Vioolsdrift or c) Ariamsvlei d) Rietfontein/Klein Menasse, or the Namibia/Botswana border gate at: e) Buitepos, f) Mohembo g) Mata-Mata and h) Ngoma touring or transiting through the Republic of Botswana to the Botswana/RSA border post at i) Ramatlabama or: j) Pioneers Gate, k) Tlokweng and l) Martin's Drift. SWAZILAND: Tourists and their personal effects touring or transiting through the Kingdom of Swaziland: 1. From a point within the Republic of South Africa touring or transiting within the Kingdom of Swaziland via the RSA/Swaziland border post at: a) Border Gate or: b) Jeppe's Reef, c) Josefsdal, d) Oshoek, e) Nerston, f) Houtkop g) Mahamba and h) Golela or the Swaziland/Mozambique border at i) Mhlumeni or j) Namaacha. 2. From a point within the Kingdom or Swaziland to a point within the Republic of South Africa via the Swaziland/RSA border post at: a) Mananga or: b) Matsamo, c) Bulembu, d) Ngwenya, e) Sandlane, f) Sicunusa, g) Mahamba and h) Lavumisa or the Mozambique/Swaziland border at i) Goba Fronteira or j) Lomahasha. ZIMBABWE: Tourists and their personal effects on tours into or through Zimbabwe: 1. From a point situated within the Republic of South Africa touring or transiting the Republic of Zimbabwe via the RSA/Zimbabwe border post at: a) Beit Bridge or the RSA/Botswana border post at: b) Ramatlabama or: c) Skilpadshek, d) Kopfontein, e) Grobler's Bridge, f) Stockpoort and g) Pontdrift touring or transiting through the Republic of Botswana to the Botswana/Zimbabwe border post at h) Kazungula or i) Plumtree or through the Zimbabwe/Mozambique border post at j) Mutare or: k) Mt Selinda, 1) Nyama-Panda 2. From a point within the Republic of Zimbabwe touring or transiting within the Republic of South Africa, via the Zimbabwe/RSA border post at a) Beit Bridge, or the Zimbabwe/Botswana border post at b) Plumtree or c) Kazungula, touring or transiting through the Republic of Botswana to the Botswana/RSA border at: d) Pontdrift or: e) Martin's Drift, f) Parr's Halt, g) Tlokweng, h) Pioneer Gate and i) Ramatlabama or the Zimbabwe/Mozambique border post at j) Machipanda or: k) Espungabera, 1) Cochemane. MOZAMBIQUE: Tourists and their personal effects on tours into or through the Republic of Mozambique: 1. From a point within the Republic of South Africa touring or transiting within the Republic of Mozambique via the RSA/Mozambique border post at a) Lebombo or the RSA/Swaziland border post at: b) Golela or: c) Mahamba, d) Nerston, e) Oshoek, f) Josefsdal and g) Jeppe's Reef touring or transiting through the Kingdom of Swaziland to the Swaziland/Mozambique border at h) Lomahasha or through the Mozambique/Zimbabwe border at: i) Mutare or j) Mt Selinda and k) Nyama-panda. 2. From a point situated within the Republic of Mozambique to a point within the Republic of South Africa via the Mozambique/RSA border post at: a) Ressano Garcia or the Mozambique/Swaziland border at b) Namaacha touring or transiting through the Kingdom of Swaziland to the Swaziland/RSA border at: c) Lavumisa or: d) Mahamba, e) Sandlane, f) Ngwenya, g) Bulembu and h) Matsamo or through the Mozambique/Zimbabwe border post at: i) Mutare or: j) Espungabera and k) Cochemane. ZAMBIA: Tourists and their personal effects on tours into and through the Republic of Zambia. 1. From a point within the Republic of South Africa touring or transiting within the Republic of Zambia via the RSA/Zimbabwe border at: a) Beit Bridge, touring or transiting through Zimbabwe to the Zimbabwe/Zambia border post at: b) Chirundu or: c) Kariba, d) Kazungula and e) Victoria Falls, or via the RSA/Botswana border post at: f) Ramatlabama or: g) Skilpadshek, h) Kopfontein, i) Grobler's Bridge, j) Stockpoort and k) Pontdrift touring or transiting through the Republic of Botswana to the Botswana/Zambia border at: 1) Kazungula, or through the Botswana/Zimbabwe border post at: m) Kazungula Road or: n) Padamatenga and o) Plumtree. 2. From a point within the Republic of Zambia to a point within the Republic of South Africa via the Zambia/Zimbabwe border post at: a) Chirundu or: b) Siavonga, c) Livingstone and d) Kazungula in transit or touring through the Republic of Zimbabwe to the

Zimbabwe/RSA border post at: e) Beit Bridge, or in transit or touring through the Republic of Zimbabwe to the Zimbabwe/Botswana border post at: f) Ramokawebana or: g) Padamatenga and h) Kazungula Road, in transit or touring through the Republic of Botswana to the Botswana/RSA border post at: i) Pontdrift or: j) Martin's Drift, k) Parr's halt, l) Tlokweng, m) Pioneer Gate and n) Ramatlabama or through the Zambia/Botswana border post at: o) Kazungula Ferry. MALAWI: Tourists and their personal effects touring or transiting through the Republic of Malawi. 1. From a point within the Republic of South Africa to a point within the Republic of Malawi via the RSA/Zimbabwe border at a) Beit Bridge in transit or touring through Zimbabwe to the Zimbabwe/Mozambique border at: b) Nyamapanda or: c) Mt Selinda d) Mutare and e) Sango, in transit or touring through Mozambique to the Mozambique/Malawi border at: f) Zobue or: q) Milange, h) Ulongwe and i) Mandimba, or from a point within the RSA to the RSA/Mozambique border post at: j) Lebombo touring or transiting through Mozambique to the Mozambique/Malawi border post at: k) Zobue, or to the RSA/Swaziland border post at: l) Border Gate or: m) Jeppe's Reef, n) Josefsdal, o) Oshoek, p) Nerston q) Mahamba or r) Golela touring or transiting through Swaziland to the Swaziland/Mozambique border post at: s) Lomahasha or t) Goba Fronteira in transit to the Mozambique/Malawi border post at u) Zobue. 2. From a point within the Republic of Malawi to a point within the Republic of South Africa via the Malawi/Mozambique border post at: a) Mwanza, touring or transiting Mozambique to the Mozambique/RSA border post at: b) Ressano Garcia, touring or transiting Mozambique to the Mozambique/Zimbabwe border post at c) Cochemane or: d) Chicualacuala, e) Espungabera and f) Machipanda, touring or transiting Zimbabwe to the Zimbabwe/RSA border at g) Beit Bridge or from Mwanza to the Mozambique/Swaziland border post at h) Lomahasha or i) Mhlumeni, touring or transiting Swaziland to the Swaziland/RSA border post at: j) Mananga or: k) Matsamo, l) Bulembu, m) Ngwenya, n) Sandlane, o) Mahamba and p) Lavumisa. NOTE: Subject to the condition that no scheduled inter-city or inter-town services may be operated in terms of this permit.

GROOT KOP NUWE WET: VERANDER JAN 2012

APPLICATIONS CONCERNING OPERATING LICENCES

Particulars in respect of applications concerning operating licences and permits (as submitted to the respective Provincial Regulatory Entities/Operating Licensing Boards or the National Public Transport Regulator) indicating, firstly, the reference number, and then—

- (a) the name of the applicant;
- (b) the place where the applicant conducts his/her/its business or wishes to conduct such business, as well as his/her/its postal address;
- (c) the nature of the application, that is whether it is an application for-
 - (i) the granting of an operating licence;
 - (ii) the granting of additional authority;
 - (iii) the amendment of a route;
 - (iv) the amendment of a time-table;
 - (v) the amendment of tariffs;
 - (vi) the transfer of an operating licence or permit;
 - (vii) the change of the name of the undertaking concerned;
 - (viii) an additional vehicle with existing authorisation; or,
 - (ix) the conversion of a permit to an operating licence (conversion from radius/area based permit to route specific operating licence in case of a minibus taxi-type or scheduled service);

as well as, in the case of an application contemplated in (ii) to (ix)-

- (x) the number of the operating licence or permit concerned.
- (d) the number and type of the vehicle or vehicles, including the passenger carrying capacity of the vehicle or vehicles involved in the application;
- (e) the nature of the public transport or proposed public transport; and
- (f) the points between or the route or routes along or the area or areas within which the public transport is conducted or the proposed public transport is to be conducted,

where any of (a) to (f) above are applicable, are published below in terms of section 59 of the National Land Transport Act, 2009 (Act No. 5 of 2009).

In terms of regulation 17 (4) of the National Land Transport Regulations, 2009, written representations supporting or opposing these applications must be lodged by hand with, or sent by registered post, electronic mail (e-mail) or fax to, the Provincial Regulatory Entity/Operating Licensing Board concerned/Public Transport Regulatory Entity, in quadruplicate and lodged by hand with, or sent by registered post, e-mail or fax to, the applicant at his/her/its advertised address [see (b) above], in single copy, within 21 (twenty-one) days from the date of this publication.

AANSOEKE AANGAANDE BEDRYFSLISENSIES

Besonderhede ten opsigte van aansoeke om bedryfslisensies en permitte (soos by die onderskeie Provinsiale Reguleringsentiteite/Bedryfslisensierade of die Nasionale Openbare Vervoerreguleerder), met aanduiding van, eerstens die verwysingsnommer, en dan-

- (a) die naam van die aansoeker;
- (b) die plek waar die aansoeker sy/haar besigheid dryf of wil dryf, asook sy/haar posadres;
- (c) die aard van die aansoek, dit wil sê of dit 'n aansoek is om-
 - (i) die toestaan van 'n bedryfslisensie;
 - (ii) die toestaan van bykomende magtiging;
 - (iii) die wysiging van 'n roete;

- (iv) die wysiging van 'n tydtafel;
- (v) die wysiging van tariewe;
- (vi) die oordrag van 'n bedryfslisensie of permit;
- (vii) die verandering van die naam van die betrokke onderneming;
- (viii) 'n bykomende voertuig met bestaande magtiging; of
- (ix) die omskakeling van 'n permit in 'n bedryfslisensie (omskakeling van radius/gebiedgebaseerde permit na roetespesifieke bedryfslisensie in die geval van 'n minibus taxitipe of geskeduleerde diens);

asook in die geval van 'n aansoek in (ii) tot (ix) bedoel-

- (x) die nommer van die betrokke bedryfslisensie of permit;
- (d) die getal en tipe voertuig of voertuie, met inbegrip van die passasierdravermoë van die voertuig of voertuie wat by die aansoek betrokke is;
- (e) die aard van die openbare vervoer of voorgenome openbare vervoer; en,
- (f) die punte waartussen, die roete of roetes waaroor, of die gebied of geiede waarbinne die openbare vervoer of voorgestelde openbare vervoer onderneem word of staan te word,

waar enige van (a) tot (f) hierbo van toepassing is, word ingevolge artikel 59 van die Wet op Nasionale Landvervoer, 2009 (Wet No. 5 van 2009), hieronder gepubliseer.

Ingevolge regulasie 17 (4) van die Nasionale Landvervoerregulasies, 2009, moet skriftelike vertoë ter ondersteuning of bestryding van hierdie aansoeke, binne 21 (een-en-twintig) dae vanaf die datum van hierdie publikasie, in viervoud, óf per hand ingedien word by, óf per geregistreerde pos gestuur word aan, die betrokke Provinsiale Reguleringsentiteit/Bedryfslisensieraad of die Nasionale Openbare Vervoerreguleerder en in enkelvoud óf per hand ingedien word óf per geregistreerde pos gestuur word aan die aansoeker by sy gepubliseerde adres [kyk (b) hierbo].

JOHANNESBURG

Address to which representations must be submitted: The Secretary, Local Road Transportation Board, Private Bag X12, Johannesburg, 2000, and the respective applicant.

Adres waarheen vertoë gerig moet word: Die Sekretaris, Plaaslike Padvervoerraad, Privaat Sak X12, Johannesburg, 2000, en die betrokke applikant.

Full particulars in respect of each application are open to inspection at the Local Road Transportation Board's office.

Volle besonderhede ten opsigte van elke aansoek lê ter insae by die Plaaslike Padvervoerraad se kantoor.

- 1) AONWN/A93859 2) Ntuna Frans Moagi 4501115494083
- P O Box 943, Mabopane, Mabopane, 0190 Mabopane Winterveldt Klipgat Taxi Association

- 4) LNWN/A26811 Renewal of OL
- 6)

- 5) 1 x 16 (Seating)
- Gazette Number: GNW0022 (21 Jun 2012)

- 7.1.) Proposed List of Routes
- 7.1.1.) Minibus taxi-type service
- 7.1.1.1. Mabopane railway Station Taxi Rank(Brits) (Origin), Bloed Street Taxi Rank(Pretoria) (Destination) -BRCNWMAWIKTA08(6000ZC10010010047802)From various parts of Winterveldt and Mabopane through Sun Valley,M17 into Ruth First into R80 Mabopane Highway, join Wellem street, Claremont street to Moot street, DF Malan street, Schubart street,Vermeulen street,DU Toit street,Beatrix street,Bloed street to Bloed street taxi rank and back. ALTENATIVE 1

From Mabopane to Pretoria through Sun valley,M17 into Ruth First join Bremmer street into Wellem street connecting Claremont street to Moot street,DF Malan street into Bloed street to Bloed street taxi rank and back. ALTERNATIVE 2

From Mabopane through Onderstepoort, Pretoria North into DF Malan, Boom street, Andries street, Du Toit street into Bloed street taxi rank.

ALTERNATIVE 3

From Mabopane through Onderstepoort into DF Malan,Boom street,PAUL kruger street,Andries street,Du Toit street into Bloed street to Bloed street taxi rank and back.

ALTERNATIVE 4

Mabopane railway station taxi rank through M17, Ruth First turn right into Mabopane highway, turn left into N4 through N1 turn left into Atterbury turn left Menlyn Shopping Centre.

From Mabopane railway station rank through Sun Valley,M17,Ruth First turn right to Mabopane Highway, turn left into Witbank highway N4,N1,turn into Lyn East turn off into Stormvoel street,Denneboon railway station to Mamelodi and back.

- 1) AONWN/A93999 2) Osche Catherine Masemola
- 4811210633083

4) LNWN/A25916 Transfer of OL6)

7.1.) Proposed List of Routes

3) 1494 Temba, Temba, TEMBA, 0407 Stinkwater Eersterus Taxi Association

1

- 5) 1 x 15 (Seating)
- Gazette Number: GNW0022 (21 Jun 2012)
- 7.1.1.) Minibus taxi-type service
- 7.1.1.1. Kopanong Shopping Complex (Origin), Mabopane (Destination) BRCNWSETA01(6001DE1100CC10046914)From Kopanong through Kanana, Durabuild road, Temba Magistrate court, Sekampaneng,Tambo village,unit 7,unit 5,Suurman, Dilopye, Stinkwater, Refentse,Mogogelo, Eersterus, F4 and Soutpan to Mabopane Railway station and back with the same route.
- 7.1.1.2. Kopanong Shopping Complex (Origin), Rosslyn(Main Rank) (Piet Pretorius) (Destination) -BRCNWSETA02(6001DE1000MV10050877)FROM KOPANONG TAXI RANK IN HAMMANSKRAAL THROUGH KANANA DURABILD ROAD, TEMBA MAGISTRATE COURT, TAMBO VILLAGE, SKAMPANENG, UNIT 7, 5 SUUR AN, DILOPYE, REFENTSE. MOGOGELO, EERSTERUS, F4, TURN LEFT INTO SOUTPAN ROUTE AND PROCEED STRAIGHT AND TURN RIGHT INTO ROSSLYN TAXI RANK AND BACK WITH THE SAME ROUTE.

1

- 1) AONWN/A94387 2) Mantontodi Amos Madumo 5307205678083
- 4) LNWN/A59393 Replacement of Vehicle6)
- 3) P O Box 177, Temba, Temba, 0407 Temba Taxi Association
- 5) 1 x 15 (Seating)
- Gazette Number: GNW0022 (21 Jun 2012)

- 7.1.) Proposed List of Routes
- 7.1.1.) Minibus taxi-type service
- 7.1.1.1. Kopanong Shopping Complex (Origin), Temba NU (Moretele Rural) (Destination) -GPTSH(TTA)3902(1001DE1201GD00152882)FROM KOPANONG SHOPPING COMPLEX TAXI RANK TURN LEFT INTO HARRY GWALA STREET, PROCEED STRAIHGT TO TEMBA, PASS THROUGH KANANA VILLGE (LEHWELERENG), TEMBA VILLAGE, TAMBO VILLAGE, UNIT D VILLAGE, UNIT 5,6 AND 7, ROCKVILL, LEBONENG, MAJANENG, LEPHENG VILLAGE, SUURMAN VILLAGE (TWEEFONTEIN), DILOPYE, DRYGIN, BOSPLAAS EAST AND WEST, BABEGI, PROCEED AND JOIN R101 TO CAROUSEL, RAMOTSE, SEKAMPANENG, MAROKONG, POSION 9 AND 12, REFILWE, KEKANA GARDENS, RENS TOWN, MANDELA VILLAGE, PIENAARS RIVIER, MAUBANE VILLAGE, GREEN SIDE, ONE AND TEN, OPPERMAN, THULWE, PRISKA, POTOANE AND TEMBA CITY SHOPPING COMPLEX RETURN BACK THE SAME ROUTE.
- 7.1.1.2. Kopanong Shopping Complex (Origin), Makapanstad Taxi Rank (Destination) -GPTSH(TTA)3901(1001DE10011H00152883)FROM KOPANONG SHOPPING COMPLEX TAXI RANK TURN LEFT INTO HARRY GWALA STREET, PROCEED STRAIHGT TO TEMBA, PASS THROUGH MAJANENG, BABELEGI, BOSPLAAS EAST, PROCEED TO DAN HOUSE VILLAGE, THOUGH MATHIBE STAD,AND PROCEED TO MAKANSTAD TAXI RANK AND RETURN BACK THE SAME ROUTE KOPANONG SHOPPING COMLEX TAXI RANK
- 7.1.1.3. Makapanstad Taxi Rank (Origin), HAMMANSKRAAL MAIN TAXI RANK (Destination) -GPTSH(TTA)3903(10011H1001N110152884)From Makapanstad Taxi rank through Mathibistad,Dertig,Dan house bosplaas, Majaneng,Temba city ,Kopanong to Hammanskraal taxi rank and return

from/van : 2012/06/19 from/van : G541 to/tot : 2012/06/19 to/tot : G541 OP.8387731. (2) BOSHIELO KJ ID NO 7503175598081. (3) DISTRICT: PRETORIA. POSTAL ADDRESS: 37248 MAHARELA CRESCENT, EXTENTION 22, MAMELODI EAST, 0122. (4) NEW APPLICATION. (5) 1 X 16 PASSENGERS. (6) THE CONVEYANCE OF OTHER. (7) AUTHORITY: THE CONVEYANCE OF: CHARTER TYPE SERVICE: NATIONAL ROUTE CODE: BOARD ROUTE CODE: 8946777 DESTINATION: TO POINTS WITH A COMMON DESTINATION WITHIN THE BOUNDARIES OF THE REPUBLIC OF SOUTH AFRICA AND BACK TO POINTS WITHIN THE PROVINCE OF GAUTENG ORIGIN: FROM POINTS SITUATED WITHIN THE PROVINCE OF GAUTENG DESCRIPTION: TRIPS MUST BE BETWEEN POINTS SITUATED WITHIN THE PROVINCE OF GAUTENG TO POINTS WITH A COMMON DESTINATION WITHIN THE BOUNDARIES OF THE REPUBLIC OF SOUTH AFRICA AND THE SAME GROUP BACK TO THE STARTING POINTS WITHIN THE PROVINCE OF GAUTENG TIME-TABLES: PRE-ARRANGED TRIPS TIME-TABLES: PRE-ARRANGED TRIPS SERVICE CONDITIONS IMPOSED BY THE BOARD: 1. THIS OPERATING LICENCE IS SUBJECT TO ALL THE RELEVANT PROVISIONS OF THE GAUTENG PUBLIC PASSENGER ROAD TRANSPORT ACT 7 OF 2001, THE GAUTENG PUBLIC PASSENGER ROAD TRANSPORT REGULATIONS OF 2002, THE NATIONAL LAND TRANSPORT TRANSITION ACT 22 OF 2000, NATIONAL ROAD TRAFFIC ACT 93 OF 1996, REGULATIONS IN TERMS OF NATIONAL ROAD TRAFFIC ACT, 1996 AND ALL BY-LAWS RELEVANT TO THE LOCAL AUTHORITIES WHERE THE OPERATOR OPERATES. 2. A VALID CERTIFICATE OF FITNESS (COF) MUST BE SUBMITTED TO THE BOARD ON AN ANNUAL BASIS ONE YEAR FROM THE DATE OF ISSUE. 3. THE VEHICLE THAT WAS APPROVED FOR THE OPERATIONS MAY NOT BE ALTERED WITHOUT BOARD'S APPROVAL 4. THE PERMIT HOLDER SHALL HAVE PUBLIC PASSENGER LIABILITY INSURANCE IN 3. THE VEHICLE THAT WAS APPROVED FOR THE OPERATIONS MAY NOT BE ALTERED WITHOUT BOARD'S APPROVAL
4. THE PERMIT HOLDER SHALL HAVE PUBLIC PASSENGER LIABILITY INSURANCE IN SUCH AMOUNTS AS DETERMINED BY THE BOARD, WHICH SHALL BE VALID FOR THE DURATION OF THE PERIOD OF THE OPERATING LICENCE AND WHICH SHALL BE AVAILABLE IN THE VEHICLE FOR INSPECTION AT ALL TIMES.
5. THE DISTINGUISING MARK ISSUED WITH THE OPERATING LICENSE MUST BE DISPLAYED ON THE VEHICLE AT ALL TIMES IN THE MANNER PRESCRIBED.
6. THE DRIVER OF THE VEHICLE MUST BE IN POSSESSION OF A VALID PROFESSIONAL DRIVING PERMIT (PRDP).
7. THIS SERVICE IS FOR THE CONVEYANCE OF GROUPS OF PASSENGERS ON PRE-ARRANGED TRIPS INCLUDING SPECIAL EVENTS WITH A CHAUFFER DRIVEN VEHICLE.
8. A SPECIAL EVENT MEANS A CULTURAL, MARRIAGE, FUNERALS, RELIGIOUS, SPORTING (SUPPORTERS OR PARTICIPANTS), RECREATIONAL EVENT, OR ANY ENTERTAINMENT, CONFERENCE, EXHIBITION OR SHOW, WHICH IS TO OCCURE OR TO BE HELD ON A SPECIFIC DAY OR A NUMBER OF SPECIFIC CONSECUTIVE DAYS AT A PREDETERMINED VENUE OR VENUES;
9. IN THE CASE OF A LONG DISTANCE SERVICE THE HOLDER MUST KEEP IN THE VEHICLE AND COMPLETE A PASSENGER LIST AS PRESCRIBED. (NAME OF PASSENGER, CONTACT PERSON, CONTACT NUMBER AND ADDRESS)
10.THE AUTHORITY AND CONDITIONS CONTAINED HEREIN MAY BE REVIEWED AT ANY TIME. TIME. NOTE: THESE CONDITIONS MUST BE DISPLAYED WITHIN THE VEHICLE. OP.8387805. (2) KUNGWINI WELFARE ORGANISATION ID NO 022731NPO. (3) DISTRICT: PRETORIA. POSTAL ADDRESS: PLOT 214, ZWAVELPOORT, ZWAVELPOORT, 0036. (4) NEW APPLICATION. (5) 1 X 21 PASSENGERS. (6) THE CONVEYANCE OF OTHER. (7) AUTHORITY: THE CONVEYANCE OF: EDUCATION AND CHARTER SERVICE: NATIONAL ROUTE CODE: BOARD ROUTE CODE: 8946787 DESTINATION: TO SUNRISE SCHOOL AND JACARANDA PRIMARY SCHOOL AT PRETORIA WEST UNDER TSHWANE METRO. ORIGIN: FROM GA-RANKUWA DESCRIPTION: EDUCATION ONDER ISHWANE MEIRO. ORIGIN: FROM GA-RANKUWA. DESCRIPTION: EDUCATION SERVICES IS SPECIFICALLY FOR THE CONVEYANCE OF LEARNERS, STUDENTS, PRE-SCHOOL CHILDREN, AND SUPERVISORS BETWEEN PLACES OF RESIDENCE (THEIR) AND EDUCATION, INSTITUTIONS. TIME-TABLES: THE SCHEDULES FOR THIS SERVICE IS AS FOLLOWS: DEPARTURE TIMES: 04H45 AM AND 07H35 AM. RETURN TIMES: 13H30 PM AND 15H30 PM. DETAILED ROUTE DESCRIPTION: FROM GA-RANKUWA HOUSE NO. 5672 ZONE 4 AT NTULI STREET AT 04H45AM DRIVE STRAIGHT TO THE T-JUNCTION THEN TURN LEFT AND PASS THE GARAGE ON THE LEFT SIDE AT THE SAME STREET OF THE GARAGE PICK UP TWO LEARNERS AT 05H00 AND DRIVE TOWARDS MANGOPE HIGH WAY AND AT THE STOP SIGN PICK UP LEARNER AT 05H15 AND DRIVE TO ZONE 16 NEXT TO UNCLE NATS SPAR, TURN RIGHT ON THE STREET AND TURN LEFT PROCEED STRAIGHT TO JOIN MANGOPE MAIN ROAD TO ZONE 2, DRIVE STRAIGHT AT THE STOP SIGN TURN LEFT TO MOROPA STREET HOUSE NUMBER 6 TO PICK TWO LEARNERS AT 05H40 AND MANE A U-TURN FACING WEST DIRECTION AND JOIN THE ROUTE THAT PASS AT THE BP GARAGE DRIVING TO ZONE 1 STRAIGHT TO THE STOP SIGN, TURN RIGHT TO MOKEFE STREET SECOND HOUSE AND PICK UP TWO LEARNERS AT 05H55 AND DRIVE TO THE THIRD STREET HOUSE NUMBER 3 AND PICK TO PASS GA- RANKUWA HOSPITAL AND PROCEED DRIVING AND PASS M17 HIGH WAY AT THE T-JUNCTION TURN LEFT IMMEDIATELY TURN RIGHT TO ENTER THE NEW SUBURB WHICH IS NEWE ESTATE TO PICK UP LAST THREE LEARNERS AT THE CIRCLE OF THE SUBURB AT 06H15 THE DIVE BACK TO MAIN ROUTE AND TURN LEFT TO ROSSLYN ROAD AND PASS NISSAN MOTOR COMPANY PROCEEDING STRAIGHT TO JOIN MABOPANE HIGH WAY ATTHE OFF ROAD TURN LEFT TO BREMMER STREET AND DRIVING STRAIGHT AND PASS VANDERHOFF STREET PROCEEDING STRAIGHT TO JOIN MABOPANE HIGH WAY AT THE OFF ROAD TURN LEFT TO BREMMER STREET AND DRIVING STRAIGHT AND PASS VANDERHOFF STREET PROCEEDING STRAIGHT TO THE TUNNEL AND PASS EXCEL GARAGE AND PRINCIPLE SUBURB FACING BAKWENA HIGH WAY TO RUSTENBURG STRAIGHT AND PASS MAUNE STREET WHICH TURN TO ATTRIDGEVILLE LOCATION FIRST ROBOT TO UNN RIGHT DRIVE TO THE SOUTH DIRECTION FACING IDKOR AT THE FOUR WAY ROBOT TURN RIGHT DRIVE TO THE SOUTH DIRECTION FACING IDKOR AT THE POUR WAY ROBOT TURN RIGHT DRIVE TO THE SOUTH DIRECTION FACING IDKOR AT THE RELEVANT PROVISIONS OF THE GAUTENG PUBLIC PASSENGER ROAD TRANSPORT ACT 7 OF 2001, THE GAUTENG PUBLIC PASSENGER ROAD TRANSPORT REGULATIONS OF 2002, THE NATIONAL LAND TRANSPORT TRANSTION ACT 22 OF 2000, NATIONAL ROAD TRAFFIC ACT 93 OF 1996, REGULATIONS IN TERMS OF NATIONAL ROAD TRAFFIC ACT, 1996 AND ALL BY-LAWS RELEVANT TO THE LOCAL AUTHORITIES WHERE THE OPERATOR OPERATES. 2. A VALID CERTIFICATE OF FITNESS (CO?) MUST BE SUBMITTED TO THE BOARD SUCH A CERTIFICATE SHALL BE RE-EVALUATED ANNUALLY. 3. THE PERMIT HOLDER SHALL HAVE PUBLIC PASSENGER LIABILITY INSURANCE IN SUCH AMOUNTS AS DETERMINED BY THE BOARD, WHICH SHALL BE VALID FOR THE DURATION OF THE VEHICLE FOR INSPECTION AT ALL TIMES. 4. THE DISTINGURSH MARK ISSUED WITH THE OPERATING LICENCE MUST BE DISPLAYED ON THE VEHICLE AT ALL TIMES IN THE MANNER PRESCRIBED. 5. THE DISTINUTION, THAT ARE CONCERNED EXCLUSIVELY WITH EDUCATION-RELATES AND EDUCATORS) ON UNSCHEDULED TRIPS TO AND FROM THER PUSPHAYED ON THE VEHI WITHOUT BOARDÆS APPROVAL 9. THE AUTHORITY AND CONDITIONS CONTAINED HEREIN MAY BE REVIEWED AT ANY TIME. NOTE: THESE CONDITIONS MUST BE DISPLAYED WITHIN THE VEHICLE THE CONVEYANCE OF CHARTER TYPE SERVICE: NATIONAL ROUTE CODE: NATIONAL KOUTE CODE: BOARD ROUTE CODE: 8934449 DESTINATION: TO POINTS WITH A COMMON DESTINATION WITHIN THE BOUNDARIES OF THE REPUBLIC OF SOUTH AFRICA AND BACK TO POINTS WITHIN THE PROVINCE OF GAUTENG GAUTENG ORIGIN: FROM POINTS SITUATED WITHIN THE PROVINCE OF GAUTENG DESCRIPTION: TRIPS MUST BE BETWEEN POINTS SITUATED WITHIN THE PROVINCE OF GAUTENG TO POINTS WITH A COMMON DESTINATION WITHIN THE BOUNDARIES OF THE REPUBLIC OF SOUTH AFRICA AND THE SAME GROUP BACK TO THE STARTING POINTS WITHIN THE PROVINCE OF GAUTENG. TIME TABLES: PRE-ARRANGED TRIPS 1. THIS OPERATING LICENCE IS SUBJECT TO ALL THE RELEVANT PROVISIONS OF THE GAUTENG PUBLIC PASSENGER ROAD TRANSPORT ACT 7 OF 2001, THE GAUTENG PUBLIC PASSENGER ROAD TRANSPORT REGULATIONS OF 2002, THE NATIONAL LAND TRANSPORT TRANSITION ACT 22 OF 2000, NATIONAL ROAD TRAFFIC ACT 93 OF 1996, REGULATIONS IN TERMS OF NATIONAL ROAD TRAFFIC ACT, 1996 AND ALL BY-LAWS RELEVANT TO THE LOCAL AUTHORITIES WHERE THE OPERATOR OPERATES. 2. A VALID CERTIFICATE OF FITNESS (COF) MUST BE SUBMITTED TO THE BOARD SUCH A CERTIFICATE SHALL BE RE-EVALUATED ANNUALLY. 3. THE VEHICLE THAT WAS APPROVED FOR THE OPERATIONS MAY NOT BE ALTERED WITHOUT BOARDÆS APPROVAL. 4. THE PERMIT HOLDER SHALL HAVE PUBLIC PASSENGER LIABILITY INSURANCE IN WITHOUT BOARDES APPROVAL. 4. THE PERMIT HOLDER SHALL HAVE PUBLIC PASSENGER LIABILITY INSURANCE IN SUCH AMOUNTS AS DETERMINED BY THE BOARD, WHICH SHALL BE VALID FOR THE AVAILABLE IN THE VEHICLE FOR INSPECTION AT ALL TIMES. 5. THE DISTINGUISHING MARK ISSUED WITH THE OPERATING LICENCE MUST BE DISPLAYED ON THE VEHICLE AT ALL TIMES IN THE MANNER PRESCRIBED. 6. THE DRIVER OF THE VEHICLE MUST BE IN POSSESSION OF A VALID PROFESSIONAL DRIVING PERMIT (PRDP). 7. THIS SERVICE IS FOR THE CONVEYANCE OF GROUPS OF PASSENGERS ON PRE-ARRANGED TRIPS INCLUDING SPECIAL EVENUE 7. THIS SERVICE IS FOR THE CONVEYANCE OF GROUPS OF PASSENGERS ON PRE-ARRANGED TRIPS INCLUDING SPECIAL EVENTS WITH A CHAUFFER DRIVEN VEHICLE. 8. A ææSPECIAL EVENTÆÆ MEANS A CULTURAL, MARRIAGE, FUNERALS, RELIGIOUS, SPORTING (SUPPORTERS OR PARTICIPANTS), RECREATIONAL EVENT, OR ANY ENTERTAINMENT, CONFERENCE, EXHIBITION OR SHOW, WHICH IS TO OCCUR OR BE HELD

ON A SPECIFIC DAY OR A NUMBER OF SPECIFIC CONSECUTIVE DAYS AT A PREDETERMINED VENUE OR VENUES; 9. THE VEHICLE MUST BE MARKED IN THE PRESCRIBED MANNER. 10. IN THE CASE OF A LONG DISTANCE SERVICE THE HOLDER MUST KEEP IN THE VEHICLE AND COMPLETE A PASSENGER LIST AS PRESCRIBED. (NAME OF PASSENGER, CONTACT PERSON, CONTACT NUMBER AND ADDRESS) THE AUTHORITY AND CONDITIONS CONTAINED HEREIN MAY BE REVIEWED AT ANY TIME. NOTE: THESE CONDITIONS MUST BE DISPLAYED WITHIN THE VEHICLE 9. THE VEHICLE MUST BE MARKED IN THE PRESCRIBED MANNER. 10. IN THE CASE OF A LONG DISTANCE SERVICE THE HOLDER MUST KEEP IN THE VEHICLE AND COMPLETE A PASSENGER LIST AS PRESCRIBED. (NAME OF PASSENGER, CONTACT PERSON, CONTACT NUMBER AND ADDRESS) THE AUTHORITY AND CONDITIONS CONTAINED HEREIN MAY BE REVIEWED AT ANY TIME. NOTE: THESE CONDITIONS MUST BE DISPLAYED WITHIN THE VEHICLE AND THE VEHICLE A PASSENGER WITHIN THE VEHICLE AND THE PRESCRIBED. (NAME OF PASSENGER, CONTACT PERSON, CONTACT NUMBER AND ADDRESS) THE AUTHORITY AND CONDITIONS CONTAINED HEREIN MAY BE REVIEWED AT ANY TIME. NOTE: THESE CONDITIONS MUST BE DISPLAYED WITHIN THE VEHICLE OP.8387808. (2) SUPERSTONE TRADING 55 ID NO 200507706123. (3) DISTRICT: PRETORIA. POSTAL ADDRESS: CLAASEN CLOSE NO8, SILVERLAKES, PRETORIA, 0081. (4) NEW APPLICATION. (5) 2 X 8 PASSENGERS. (6) THE CONVEYANCE OF OTHER. (7) AUTHORITY: (7) AUTHORITY: THE CONVEYANCE OF: TOURIST SERVICE: NATIONAL ROUTE CODE: BOARD ROUTE CODE: 8946778 DESTINATION: TO ALL TOURIST ATTRACTIONS WITHIN THE REPUBLIC OF SOUTH BOARD ROUTE CODE: 8946778
DESTINATION: TO ALL TOURIST ATTRACTIONS WITHIN THE REPUBLIC OF SOUTH AFRICA.
ORIGIN: FROM POINTS WITHIN GAUTENG
DESCRIPTION: TOURIST AND THEIR PERSONAL EFFECTS FROM POINTS WITHIN GAUTENG TO TOURIST ATTRACTIONS WITHIN THE REPUBLIC OF SOUTH AFRICA AND RETURN.
TIME TABLES: ON PRE-ARRANGED TRIPS
SERVICE CONDITIONS IMPOSED BY THE BOARD:
1. THIS OPERATING LICENCE IS SUBJECT TO ALL THE RELEVANT PROVISIONS OF THE GAUTENG PUBLIC DASSENGER ROAD TRANSPORT ACT 7 OF 2001, THE GAUTENG PUBLIC DASSENGER ROAD TRANSPORT ACT 7 OF 2007, THE GAUTENG PUBLIC DASSENGER ROAD TRANSPORT ACT 7 OF 2007, THE GAUTENG PUBLIC TASSENGER ROAD TRANSPORT ACT 7 OF 2007, THE GAUTENG PUBLIC DASSENGER TOAD TRAFFIC ACT, 1996 AND ALL BY-LAWS RELEVANT TO THE LOCAL AUTHORITIES WHERE THE OPERATOR OPERATES.
2. A VALID CERTIFICATE OF FITNESS (COF) MUST BE SUBMITTED TO THE BOARD SUCH ACCERTIFICATE SHALL BE RE-EVALUATED ANNUALLY.
3. THE PERMIT HOLDER SHALL HAVE PUBLIC PASSENGER LIABILITY INSURANCE IN SUCH AMOUNTS AS DETERMINED BY THE BOARD, WHICH SHALL BE VALID FOR THE DURATION OF THE PERIOD OF THE OPERATING LICENCE AND WHICH SHALL BE AVAILABLE IN THE VEHICLE FOR INSPECTION AT ALL TIMES.THE DISTINGUISHING MARK ISSUED WITH THE OPERATING LICENCE MUST BE DISPLAYED ON THE VEHICLE AT ALL THES IN THE MANNER PRESCRIBED
4. THE DRIVER OF THE VEHICLE MUST BE IN POSSESSION OF A VALID PROFESSIONAL DRIVING PERMIT (PROP).
5. NO DAILY SCHEDULED SERVICES OPERATING IN ACCORDANCE WITH A TIMETABLE WILL BE UNDERTAKEN BY THE HOLDER OF THIS OPERATING LICENCE IN TERMS OF THIS AUTHORITY TO ANY OTHER PROSON ACCOMPANYING THE TOURIST, SATON ANY POINT REFERRED TO INT HE SAME POINT NOT WITHSTANDING THAT THE POINT OF EMBARKING MAY DIFFER FROM DISEMBARKING
6. THE TOURIST/S TARVEL IN A GROUP AND ALL TOURIST WITH INFERANDING THE TOURIST, FORMARY DIG APAPCYDED THE DRIVER OF THE VEHICLE TO MICH THIS OPERATING LICENCE RELEVANT MATTER. (IN THE CASE OF A VEHICLE TRA AFRICA. 9. TH TIME. THESE CONDITIONS MUST BE DISPLAYED WITHIN THE VEHICLE NOTE: OP.8387809. (2) SUPERSTONE TRADING 55 ID NO 200507706123. (3) DISTRIC PRETORIA. POSTAL ADDRESS: CLAASEN CLOSE NO8, SILVERLAKES, PRETORIA, 0081. (4) NEW APPLICATION. (5) 1 X 5 PASSENGERS. (6) THE CONVEYANCE OF OTHER. (7) AUTHORITY: THE CONVEYANCE OF: TOURIST SERVICE: NATIONAL ROUTE CODE: BOARD ROUTE CODE: BOARD ROUTE CODE: 8946779 DESTINATION: TO ALL TOURIST ATTRACTIONS WITHIN THE REPUBLIC OF SOUTH AFRICA. (3) DISTRICT: AFRICA. ORIGIN: FROM POINTS WITHIN GAUTENG DESCRIPTION: TOURIST AND THEIR PERSONAL EFFECTS FROM POINTS WITHIN GAUTENG

TO TOURIST ATTRACTIONS WITHIN THE REPUBLIC OF SOUTH AFRICA AND RETURN. TIME TABLES: ON PRE-ARRANGED TRIPS SERVICE CONDITIONS IMPOSED BY THE BOARD: 1. THIS OPERATING LICENCE IS SUBJECT TO ALL THE RELEVANT PROVISIONS OF THE GAUTENG PUBLIC PASSENGER ROAD TRANSPORT ACT 7 OF 2001, THE GAUTENG PUBLIC PASSENGER ROAD TRANSPORT REGULATIONS OF 2002, THE MAIND TRANSPORT TRANSITION ACT 22 OF 2000, NATIONAL ROAD TRAFFIC ACT 93 OF 1996, REGULATIONS IN TERMS OF NATIONAL ROAD TRAFFIC ACT, 1996 AND ALL BY-LAWS RELEVANT TO THE LOCAL AUTHORITIES WHERE THE OPERATOR OPERATES. 2. A VALID CERTIFICATE OF FITNESS (COP) MUST BE SUBMITTED TO THE BOARD SUCH ACCERTIFICATE SHALL BE FE-EVALUATED ANNUALLY. 3. THE PERMIT HOLDER SHALL HAVE PUBLIC PASSENGER LIABILITY INSURANCE IN SUCH AMOUNTS AS DETERMINED BY THE BOARD, WHICH SHALL BE VALID FOR THE DURATION OF THE PERIOD OF THE OPERATING LICENCE AND WHICH SHALL BE AVAILABLE IN THE VEHICLE FOR INSPECTION AT ALL TIMES. THE DISTINGUISHING MARK ISSUED WITH THE OPERATING LICENCE MUST BE DISPLAYED ON THE VEHICLE AT ALL TIMES IN THE MANNER PRESCRIBED 4. THE DRIVER OF THE VEHICLE MUST BE IN POSSESSION OF A VALID PROFESSIONAL DRIVING PERMIT (PRDP). 5. NO DAILY SCHEDULED SERVICES OPERATING IN ACCORDANCE WITH A TIMETABLE WILL BE UNDERTAKEN BY THE HOLDER OF THIS OPERATING LICENCE IN TERMS OF THIS AUTHORITY FROM ANY POINT REFERRED TO IN THE SAID AUTHORITY TO ANY OTHER POINT REFERRED TO HEREIN. 6. THE TOURIST/S TRAVEL IN A GROUP AND ALL TOURIST COMPRISING SUCH A GROUP SHALL EMBARK AND DISEMBARK AS A GROUP AT THE SAME POINT NOT WITHSTANDING THAT THE POINT OF EMBARKING MAY DIFFER FROM DISEMBARKING 7. WHEN TOURIST/S TRAVEL IN A GROUP AND ALL TOURIST COMPRISING SUCH A GROUP SHALL EMBARK AND DISEMBARK AS A GROUP AT THE SAME POINT NOT WITHSTANDING THAT THE POINT OF EMBARKING MAY DIFFER FROM DISEMBARKING 7. WHEN TOURIST/S ARE CONVEYED THE DRIVER OF THE VEHICLE TO ANY MATTER, SUCH TOURIST WITH INFORMATION OR COMMENTS WITH RECARD TO ANY MATTER, SUCH TOURIST WITH INFORMATION OR COMMENTS W TO TOURIST ATTRACTIONS WITHIN THE REPUBLIC OF SOUTH AFRICA AND RETURN. TIME. NOTE: THESE CONDITIONS MUST BE DISPLAYED WITHIN THE VEHICLE OP.8387871. (2) CITY OF TSHWANE ID NO 4000142267. (3) DISTRICT: PRETORIA. POSTAL ADDRESS: PO BOX 890, PRETORIA, PRETORIA, 0001. (4) ADDITIONAL VEHICLE. (5) 2 X 46 PASSENGERS. (6) THE CONVEYANCE OF OTHER. (7) AUTHORITY: COLBYN 4 OUT: ANDRIES (CHURCH & PRETORIUS) (L) SCHOEMAN (L) VAN DER VAN DER WALT (R) VERMEULEN (R) DU TOIT (L) KERK (R) HILL (L) SCHOEMAN DUNCAN (L) (R) PRETORIUS IN: PRETORIUS (R) HILL CHURCH (L) PRINSLOO
(R) PRETORIUS STAGES (2) 1. WEST OF LEYDS 2. PRETORIUS (TERM) COLBYN 5 COLBYN 6 OUT : OUT : ANDRIES (CHURCH & PRETORIUS) (L) SCHOEMAN (L) VAN DER WALD (R) VERMEULEN (R) DU TOIT (L) DU TOIT ANDRIES (CHURCH & PRETORIUS) SCHOEMAN (L) (L) VAN DER WALD (R) VERMEULEN (R) DU TOIT CHURCH CHURH (L) (L) (R) HILL (R) HILL(L) SCHOEMAN (L) SCHOEMAN DUNCAN (TERM) (L) (L) DUNCAN GORDON (B) THOMSON

GOVERNMENT GAZETTE, 6 JULY 2012

(R)	AMOS	

IN:

(R) AMOS (L) GIRDLER (L) DOREEN (R) MANNING (R) GUTHRIE (R) DOREEN GIRDLER (L) AMOS GORDON-GLYN (R) (L) PRETORIUS (R) HILL(R) CHURCH PRINSLOO (L) (L) (L) PRINSLOO (R) PRETORIUS STATES (2): 1. WEST OF LEYDS 2. AMOS (TERM) SILVERTON 1 OUT: ANDRIES (CHURCH & PRETORIUS) (L) SCHOEMAN (L) VAN DER WALT (R) VERMEULEN (R) DU TOIT (L) CHURCH DEFTORIA PRETORIA (L) WALTLOO (R) FLAMINK (L) SERVICE ROAD IN: TERM (R) FISKAAL
(L) KOKKEWIET (R) SYSIE (R) KORHAAN (R) FLAMINK (L) WATLOO (R) PRETORIA CHURCH (L) PRINSLOO
(R) PRETORIUS STAGES (4): 1. WEST OF LEYDS 2. END STREET 3. C/O CRESWELL EN MORELETA 4. (TERM) SERVICE ROAD

SILVERTON 3 OUT: ANDRIES (CHURCH & PRETORIUS) (L) SCHOEMAN (R) VAN DER WALT (R) VERMEULEN (R) DU TOIT

(B) GORDON AMOS GIRDLER (R) (L) (L) DOREEN (R) MANNING (R) GUTHRIE (R) DOREEN (L) GIRDLER (R) AMOS (L) GORDON (L) CHURCH PRETORIA (L) CRESWELL (TERM) IN: CRESWELL (R) PRETORIA CHURCH THOMSON (R) (R) (W) GORDON (R) AMOS GIRDLER (L) (L) DOREEN (R) MANNING (R) GUTHRIE (R) DOREEN (L) GIRDLER (R) AMOS GORDON (L) ÌВ) GLYN (R) PRETORIUS (R) HILL (L) CHURCH (L) PRINSLOO (R) PRETORIUS (R) PRETORIOS STAGES (3): 1.WEST OF LEYDS 2.EAST OF KILNERTON 3.CRESWELL (TERM) SILVERTON 2 OUT: ANDRIES (CHURCH & PRETORIUS) (L) SCHOEMAN (L) VAN DER WALT (R) VERMULEN (R) DU TOIT (L) CHURCH PRETORIA (L) WATLOO RD (R) CHRYSLER RD UP TO SAMCOR TN: SAMCOR CHRYSLER (L) WATLOO (R) PRETORIA CHURCH (L) PRINSLOO
(R) PRETORIUS STAGES (4): 1. WEST OF LEYDS 2. END STREET 3. JAMES DRIVE 4. (TERM) SERVICE ROAD SCHOOLS: SILVERION HOTR - J. BOSMAN SILVERION LAER - DE BOULEVARD CBC - PRETORIA RD MEYERSPARK OUT: ANDRIES (CHURCH & PRETORIUS) (L) SCHOEMAN (L) SCHOEMAN (L) VAN DER WALT (R) VERMEULEN (R) DU TOIT

(L) CHURCH PRETORIA
(R) WATERMAYER
(R) KEUNING (000)
(L) ANNE MARIE
(R) SIMMETRIE
(R) KEGEL
(L) ELLIPS (TERM) CHURCH (L) CUSSONIA AVE (R) WATERMAYER (L) (R) VAN WYK (L) PIENAAR (TERM) ÌN: IN: ELLIPS MANSER (000) ERASMUS (L) HIPERBOOL (R) (L) HIPERBOOL (L) KEGEL (R) SIMMETRIE (L) ANNE MARIE (R) KEUNING (L) PRETORIA (Г) (R) ROOS CARINUS (R) VAN NIEKERK WATERMEYER CUSSONIA AVE PRETORIA RD (R) (L) CHURCH (R) (L) (L) PRINSLOO
(R) PRETORIUS CHURCH (L) PRINSLOO (R) PRETORIUS (R) PRETORICE
STAGES (4):
1. WEST OF LEYDS
2. END STREET
3. ORPHEN AVE
4. TERM (PIENAAR STREET) STAGES (4): 1. WEST OF LEYDS 2. END STREET 3. JAMES DRIVE 4. TERM (ELLIPS) SCHOOL: MEYERSPARK LAER - MANZER STREET MURRAYFIELD IN: OUT: TERM ANDRIES (CHURCH & PRETORIUS) ANDRIES (CHURCH & (L) SCHOEMAN (L) VAN DER WALT (R) VERMEULEN (R) DU TOIT (L) CHURCH (R) CUSSONIA AVE ALBERTUS (R) JOAN (R) NATALIE (R) CLYDE GRACE/HARDEKOOL (L) (R) NABOOM (R) CUSSONIA AVE
(R) SAMSON
(L) BRUMMERIA/ORPEN
(L) MISPEL (OOO)/YSTERHOUT
(L) BOEKENHOUT
(L) TAMBOTI/WATERMEYER
(R) NABOOM (OOO)
(L) HARDEKOOL/GRACE
(R) CUVDE (L) (R) WATERMEYER/TAMBOTI BOEKENHOUT YSTERHOUT/MISPEL (R) (R) ORHPEN/BRUMMERIA (R) SAMSON (L) CUSSONIA AVE (L) CHURCH (R) CLYDE (L) PRINSLOO (L) NATALIE (R) PRETORIUS (L) JOAN (L) ALBERTUS TERM STAGES (4): 1. WEST OF LEYDS 2. END STREET 3. ORPHEN AVE 4. TERM (ALBERTUS EN SIMON VERMOTEN) SCHOOLS: SKUILKRANS LAER - GRACE AVE GERMAN SCHOOL - SIMON VERMOTEN RD BROOKLYN 4 OUT: VERMEULEN (PAUL KRUGER & ANDRIES) (R) DU TOIT (L) SCHOEMAN (R) PARK (R) BURNETT (R) GROSVENOR (L) PROSPECT (L) DUNCAN (L) BURNETT (TERM) STAGES (2). OUT: IN: BURNETT (L) PARK SCHOEMAN (L) MEINTJIES (R) KOTZE (R) NELSON MANDELA (L) PRETORIUS (A) EAST OF HAMILTON (B) TERM (C/O BURNETT & DUNCAN) BROOKLYN 5 BROOKLYN 8 OUT: OUT: VERMEULEN (PAUL KRUGER & ANDRIES) (R) DU TOIT (L) SCHOEMAN (R) PARK VERMEULEN (PAUL KRUGER & ANDRIES) (R) DU TOIT (L) SCHOEMAN (R) PARK (R) BURNETT BURNETT (R) (R) DUNCAN (R) DUNCAN

(L) FEHRSEN/WATERKLOOF
(R) CROWN BROOKLYN CIRCLE (TERM) JULIUS JEPPE (TERM) IN: TN: DUNCAN JULIUS JEPPE (L) BURNETT
(L) PARK CROWN (L) WATERKLOOF/FEHRSEN (R) DUNCAN
(L) BRUNETT
(R) PARK
(L) SCHOEMAN (L) SCHOEMAN (L) GREEF (L) MEINTJIES (R) ESSELEN (L) SCHOEMAN (L) GREEF (R) ESSELEN (L) MEINTJIES (R) KOETZE (R) NELSON MANDELA (L) PRETORIUS (R) KOETZE (R) NELSON MANDELA (L) PRETORIUS (D) FREIONICO STAGES (2): (A) EAST OF HAMILTON (B) TERM (C/O CROWN & JULIUS JEPPE) STAGES (2): (A) EAST OF HAMILTON (B) TERM (BROOKLYN CIRCLE) SCHOOLS: SCHOOL: GIRLS HIGH - BURNETT WATERKLOOF ENGLISH MEDIUM - MILNER ARCADIA PRIMARY - FARENDEN PTA TECH HIGH - PARK LYNNWOOD RIDGE DIE WILGERS OUT: OUT: OUT: VERMEULEN (PAUL KRUGER & ANDRIES) (R) DU TOIT (L) SCHOEMAN (R) PARK (R) BURNETT (R) BURNETT (R) DUNCAN (L) LYNNWOOD VERMEULEN (PAUL KRUGER & ANDRIES) VERMEULEN (P. (R) DU TOIT (L) SCHOEMAN (R) PARK (R) BURNETT (R) DUNCAN (L) LYNNWOOD (L) CAMELIA (R) FREESIA (L) LYNNWOOD (L) CAMELIA (R) LANCIA JACOBSON CAMELIA (L) HIBUSCUS (L) (R) (R) SPITSKOP (R) GLOUDINA (L) THEUNS LEZARD (Г) SUSAN (R) (L) (L) ROSSOUW (L) SOENDAN PIET LOUW ROSSOUW RUBIDA TERESA (L) (R) (L) (R) (L) TERESA (L) ZORBA (R) PECAN PLACE (L) GORDON VERSTER (R) SHIRLEY AVE-EAST (R) KANDELAAR (L) LEXTON (R) FRANGIPANI (TERM) TN. IN: GORDON VERSTER TERM SAME AS OUT. ROSSOUW TN: FRANGIPANI (L) ROTSVYGIE
(R) FRANGIPANI (R) (R) (R) UITSPAN REMSKOEN SAME AS OUT. SCHOEMAN POWER (L) VERKENNER (L) GREEF (R) ESSELEN (L) MEINTJIES (R) KOTZE (R) KOSMOS (R) SWAARD SWAARDLELIE (L) (R) ROSSOUW LYNNWOOD (R) NELSON MANDELA (L) PRETORIUS (R) DUNCAN (L) BURNETT (L) SCHOEMAN / PARK (ц) GREEF (R) ESSELEN (L) MEINTJIES (R) KOTZE (L) PRETORIUS STAGES (4): 1. EAST OF HAMILTON 2. WEST OF OXS 3. DAVENTRY STAGES (4): 1. HAMILTON 2. OX 3. DAVENTRY ROAD SCHOOLS: DIE WILGERS HOTR - FRANK RD LYNNWOOD RIDGE PRIMARY - LANCIA / HIBUSCUS WILLOW RIDGE HIGH - VERKENNER SUNNYSIDE 1 WATERKLOOF RIDGE

OUTS OUT: VERMEULEN (PAUL KRUGER & ANDRIES) (R) DU TOIT (L) SCHOEMAN (R) PARK (R) LEYDS (L) RISSIK / WALKER (R) QUEEN WILHELMINA (L) MAIN (R) KLOOF R) KLOOF (L) RIGEL (R) ERIDANUS PLEIADES JUPITER POLARIS (L) (R) (R) NEPTUNE (L) (R) RIGEL (R) SCHOONGEZICHT / CLIFF (L) KOEDOESNEK (L) HANS STRIJDOM (R) BOEING (L) ALANDALE (L) BARNARD (R) KLIPBANK (TERM) IN: (L) PEDI (L) PEDI
(R) SPARTAN
(R) SELBY
(R) KLIPBANK
(L) VOGEL
(R) WOODY
(L) DENNEL
(R) TURF
(R) TRAITON
(L) KLIPBANK (L) KLIPBANK (L) KLIPBANK SAME AS OUT (L) MEINTJIES (R) KOTZE (R) NELSON MANDELA (L) PRETORIUS STACES (A) STAGES (4): 2. ALBERT STR 3. KOEDOESNEK AVE 4. TEMINUS SUNNYSIDE 3 OUT: VERMEULEN (PAUL KRUGER & ANDRIES) (R) DU TOIT (L) SCHOEMAN (R) NELSON MANDELA (L) ESSELEN (L) KOTZE/JORISSEN (R) LYNNWOOD (R) ROPER (TERM) IN: (L) LYNNWOOD (L) JORISSEN (R) LEYDS (L) ESSELEN (L) ESSELEN
(L) MEINTJIES
(R) KOTZE
(R) NELSON MANDELA
(L) PRETORIUS
STAGES (2):
(A) EAST OF TROYE
(B) TERM (C/O LYNNWOOD & ROPER)
SCHOOLS: SCHOOLS: AFR HOTR SEUNS - JORISSON AFR HOTR MEISIES - BOND LYNNWOOD MANOR OUT: VERMEULEN (PAUL KRUGER & ANDRIES) (R) DU TOIT (L) SCHOEMAN (R) NELSON MANDELA (L) ESSELEN (L) BOURKE

OUT: OUT: VERMEULEN (PAUL KRUGER & ANDRIES) (R) DU TOIT (L) SCHOEMAN (R) NELSON MANDELA (L) ESSELEN (R) BOURKE (R) WORKE (R) (R) KOTZE LEYDS (TERM) IN: (L) ESSELEN (L) MEINTJIES (R) KOTZE (R) NELSON MANDELA PRETORIA (Ĺ) STAGES (2): 2. TERM (C/O LEYDS & JORISSEN) SUNNYSIDE 2 OUT: VERMEULEN (PAUL KRUGER & ANDRIES) VERMEULEN (PAUL KRUGER & A (R) DU TOIT (L) SCHOEMAN (R) NELSON MANDELA (L) ESSELEN (L) KOTZE/JORISSEN (TERM) IN: JORISSEN/KOTZE (R) LEYDS (L) ESSELEN (L) MEINTJIES (R) KOTZE (R) NELSON MANDELA (L) PRETORIUS STAGES (2): (A) EAST OF TROYE (B) TERM STAGES SCHOOLS: PTA OOS LAER - ROPER AFR HOTR SEUNS - JORISSON AFR HOTR MEISIES - BOND FAERIE GLEN OUT: VERMEULEN (PAUL KRUGER & ANDRIES) (R) DU TOIT (L) SCHOEMAN (R) NELSON MANDELA (L) ESSELEN

(L) BOURKE

 (R) SPUY (R) WALTON JAMESON (L) JORISSEN (R) LYNNWOOD (L) KINGS HIGHWAY	 (R) SPUY (R) WALTON JAMESON
MIMOSA (R) RODERICKS (L) QUEENS CRESCENT (L) FLINDERS (R) SAPPERS CONTOUR (L) DEREKS (R) RODERICKS (R) RODERICKS (R) KINGS HIGHWAY (R) MEIRING NAUDE (L) LYNBURN	LYNNWOOD (L) JORISSEN (L) MANITOBA (R) GLENWOOD (L) MANITOBA (TERM)
(R) HOMER (L) LARCH/WILDEVY (TERM)	
IN:	IN:
(R) CAROL/LARCH	(R) LOUISIANA
(R) HOMER	(R) COLORADO
(L) LYNBURN	(L) KENTUCKY
SAME AS OUT	(R) SELIKATS
ESSELEN	(L) GRAAF REINET
(L) MEINTJIES	(R) RHODE / PLETTENBERG / TIPPERARY
(R) KOTZE	(L) OSHOEK
(R) NELSON MANDELA	(L) PATRICK
(L) PRETORIUS	 (R) CLIFFENDALE (R) OLD FARM (L) STONEWALL (L) KOEDOEBERG (L) SELIKATS (R) ALASKA (L) MANITOBA SAME AS OUT ESSELEN (L) MEINTJIES (R) KOTZE (R) NELSON MANDELA (L) PRETORIUS
STAGES (4):	STAGES (4):
1. EAST OF TROYE	1. EAST OF TROYE
2. WEST OF OX 3. DAVENTRY	2. WEST OF OX 3. C/O GLENWOOD & LYNNWOOD 4. TERM (MANITOBA)
4. TERM (WILDEVY)	4. TERM (MANITOBA)
SCHOOL:	SCHOOLS:
LYNNWOOD LAER - RODERICKS	ST ALBANS COLLEGE - CLEARWATER MENLO PARK HOTTR - ROSEMARY
GARSFONTEIN 1 OUT:	GARSFONTEIN 3
VERMEULEN (PAUL KRUGER & ANDRIES)	VERMEULEN (PAUL KRUGER & ANDRIES)
(R) DU TOIT	(R) DU TOIT
(L) SCHOEMAN	(L) SCHOEMAN
(R) NELSON MANDELA	(R) NELSON MANDELA
(L) ESSELEN	(L) ESSELEN
(L) BOURKE	(L) BOURKE
(R) SPUY	(R) SPUY
(R) WALTON JAMESON	(R) WALTON JAMESON
(L) JORISSEN	(L) JORISSEN
(R) LYNNWOOD	(R) LYNNWOOD
(R) BROOKLYN	(R) ATTERBURY
(L) ANDERSON	(L) THE VILLAGE
(L) 11TH STREET	(R) THE HILLSIDE
(R) ATTERBURY	(L) KLARINET
(R) JACQUELINE	(L) ATTERBURY
(L) JACQUELINE	(R) LOIS
(L) TREVOR GETHING	(L) GARSFONTEIN
(R) ALBERT ADAMSON (L) SNOWY WALKER	(L) COROBAY
(R) ALSATION	(R) ARAMIST / SERENE (R) LANDI (I) MERCHOND
(L) ADELA	(L) KEESHOND (L) ISSIE_SMUTS
(R) CICELY	(R) SERENE
(R) ELVIRA	(R) VELDDRIF
(L) HESTELEEN (R) WINDSOR (TERM)	(L) WINDSOR (TERM)
IN:	IN:
(L) THELMA	(R) UNA
(L) ESTHER	(L) VLEILAND

(L) NIEUWHOUT
(L) LEVINIA
(L) HESTELEEN SAME AS OUT ESSELEN (L) MEINTJIES (R) KOTZE (R) NELSON MANDELA (L) PRETORIUS STAGES (4): 1. EAST OF TROYE 2. BROOKLYN 3. C/O ATTERBURY & GARSFONTEIN 4. TERM (C/O HESTELEEN & WINDSOR) SCHOOLS: BROOKLYN PRIMARY - MURRAY MENLO PARK LAER - THOMAS EDISON MUCKLENEUK 8 OUT: VERMEULEN (PAUL KRUGER & BOSMAN) (R) ANDRIES (L) SKINNER (R) KOTZE (R) TROYE (R) WALKER (L) MEARS (L) RIDGE (R) PRELLER UNISA (TERM) IN: PRELLER (L) RIDGE (R) MEARS (L) KOTZE (R) NELSON MANDELA (L) SKINNER (R) PAUL KRUGER STAGES (2): 1. NORTH OF BEREA 2. TERM (UNISA) OUT: VERMEULEN (PAUL KRUGER & BOSMAN) (R) PRINSLOO (L) JACOB MARE/RISSIK/WALKER/CHARLES (R) BROOKLYN (L) HAZELWOOD (R) 26TH STEET - SELATT (L) CARCENT (R) 26TH STEET -(L) GARSFONTEIN (R) LOIS (TERM) IN: IN: (L) PAPRIKA (L) SAFFRON (L) NUTWEG (R) LOIS SAME AS OUT WALKER (R) VAN DER WALT (L) PRETORIUS

(R) MELINDA LANCELOT DROSTDY (R) (R) (L) HANNARIE (R) WINDSOR SOOS UIT MĚIŇTJIÊS (L) (R) KOTZE (R) NELSON MANDELA (L) PRETORIUS STAGES (4): 1. EAST OF TROYE 2. WEST OF OX 3. C/O ATTERBURY & GARBFONILLA 4. TERM (C/O WINDSOR & VELDDRIF) **GARSFONTEIN 2** OUT: VERMEULEN (PAUL KRUGE & ANDRIES) (R) DU TOIT (L) SCHOEMAN (R) NELSON MANDELA (L) KOTZE / JORISSEN (L) LYNNWOOD (R) BROOKLYN ANDERSON (L) (L) 11TH AVE (R) ATTERBURY (R) (R) JACQUELINE / ST BERNARD (L) BORŽOI (TERM) IN: BORZOT BLOEDHOND / STEEKBAARD (R) BASENJI (L) (R) TIERVIS (R) COCKER (R) GREAT DANE BASSET (L) (Γ) LASSIE ST BERNARD (L) (R) BEAGLE (R) PRONKRUG DALMATION (L) CORGI (R) RETRIEVER (L) (R) BORZOI (L) ST BERNARD SAME AS OUT (K) KOTZE
(R) NELSON MANDELA
(L) PRETORIUS
STAGES (4):
18. EAST OF TROYE
19. BROOKLYN
20. C/O ATTERBURY & GARSFONTEIN
21. TERM (C/O BORZOI & ST BERNARD)
LUKASRAND
OUT: OUT: VERMEULEN (PAUL KRUGER & ANDRIES) (R) PRINSLOO (L) JACOB MARE / RISSIK (R) CELLIERS (L) BEREA (R) ORMONDE (R) LENTE (TERM) IN: (R) SIBELIUS (R) LINGBEEK KRUIN (L) (R) SMITH (L) BEREA (R) CELLIERS (L) WALKER

(R) VAN DER WALT

(L) PRETORIUS (L) PRETORIOS STAGES (2): 1. OUT - SOUTH OF WALKER 2. IN - WEST OF CELLIERS 3. TERM (C/O LENTE & SIBELIUS) WATERKLOOF GLEN STAGES (3): 1. CELLIERS 2. PIENAAR 3. TERM (LOIS) BROOKLYN 10 OUT : OUT: DAUL KRUGER (PRETORIUS & SCHOEMAN) (L) JACOB MARE/RISSIK/WALKER/CHARLES (R) ATTERBURY (R) LOIS ST____ PAUL KRUGER (PRETORIUS & SCHOEMAN) (L) JACOB MARE RISSIK WALKER (R) QUEEN WILHELMINA (L) MAIN (R) CROWN (L) GARSFONTEIN (R) COROBAY (Ĺ)) TUCKER GINA (L) ALBERT (R) PINASTER (L) MAROELANA (R) NUWE HOOP (R) (R) COROBAY (R) GARSFONTEIN ANTON VAN WOUW (R) BEETHOVEN (L) GARSFONTEIN (R) CHOPIN (R) SELATI (L) (R) DUVERNOY (TERM) CLUB (L) (R) MATROOSBERG (L) DELY / LOIS (R) ROSSLYN (R) GWEN
(L) MONTY
(R) YVONNE (R) BRUCE (L) JOY (L) WENDY WENDY / BAREND SPIES WILLIAM NICOL (R) (TERM) IN: IN: LILKEN WILLIAM NICOL (L) ROVER (R) GARIEP (R) (L) RUDOLF (L) DE KLER (R) HERMINA (́L) (L) VERDI CLARENCE JONATHAN DE KLERK (R) (R) (R) RUDOLF (L) WENDY ROVER (L) JOY (R) BRUCE (L) BEVAL COERT STEYNBERG SAME AS OUT (L) LOERT STEINEL HUGH MCKINNEL JOHN SCOTT ISSIE SMUTS (R) WALKER SCHEIDING (L) (R) PAUL KRUGER (L) DUVERNOY (L) (R) CHOPING (R) CHOPING SAME AS OUT WALKER / SCHEIDING
(R) PAUL KRUGER
STAGES (4):
1. CELLIERS
2. PIENAAR
3. C/O GARSFONTEIN & ATTERBURY
4. TERM (C/O DUVERNOY & CHOPIN)
SCHOOLS: STAGES (4): 1. CELLIERS 2. JULIUS JEPPE 3. LOIS 4. TERM SCHOOLS: TERM (WILLIAM NICOL) SCHOOLS: GLENSTANTIA PRIMARY - NEVELING CONSTANTIA PARK LAER - ROVER ANTON VAN WOUW WATERKLOOF PRIMARY ALPHEN PARK HOTR MUCKLENEUK 7 MORELETAPARK OUT: OUT: VERMEULEN (PAUL KRUGER&BOSMAN (R) ANDRIES (L) JACOB MARE/RISSIK/WALKER (R) QUEEN WILHELMINA (R) TOTIUS (TERM) PAÜL KRUGER (PRETORIUS & SCHOEMAN) (L) JACOB MARE / RISSIK / WALKER / CHARLES (R) ATTERBURY (R) LOIS (L) GARSFONTEIN HANS STRYDOM DRIVE DELFI - RUBENSTEI (L) (R) - RUBENSTEIN (R) GITHA (R) AMY (L) ROOITOU (L) LORNA (R) BATES LOBELIA (L) (ц) BLOUHAAK (R) RUBENSTEIN (TERM) IN: IN: VIA RUBENSTEIN (R) GEORGE STORRAR

 (L) WEKKER (R) PAUL (R) JACQUES (R) FRENSCH (R) SONJA (L) WITDORING (L) RUBENSTEIN (R) CONAN (R) HELIOS (L) VAN BERGEN (L) RUBENSTEIN OPPOSITE DIRECTION 	 (L) SERVICE ROAD (R) WENNING (L) QUEEN WILHELMINA (L) GEORGE STORRAR (R) TOTIUS SAME AS OUT WALKER / SCHEIDING (R) PAUL KRUGER
WALKER SCHEIDING PAUL KRUGER STREET STAGES (4): 1. CELLIER 2. PIENAAR 3. HYPERAMA 4. TERM MONUMENT PARK 1 OUT: PAUL KRUGER (PRETORIUS & SCHOEMAN) PAUL KRUGER (L) RAILWAY (R) ANDRIES (R) NELSON MANDELA (R) MAKOU (L) MAKOU (L) MAKOU (L) MAKOU (L) MAKOU (L) KOLGANS (R) WINDSWAWEL (L) KRANSDUIF (R) PIET MY VROU (L) DIEDRIKKIE (L) KELKIEWYN (R) KUIKENDIEF (L) KALKOEN (R) VELDPOU	<pre>STAGES (2): 1. CELLIERS 2. TERM (TOTIUS) MONUMENT PARK 2 OUT: PAUL KRUGER (PRETORIUS & SCHOEMAN) (R) ANDRIES (R) NELSON MANDELA (L) ELEPHANT (R) TIGER (R) SKILPAD / CLIFF (L) BROSDORING (R) RIDGEVIEW (R) MUSKEJAAT (L) CLIFF (R) KOEDOESNEK (L) HANS STRIJDOM (R) BOEING (TERM)</pre>
 (R) VISAREND (L) MAKOU (R) NELSON MANDELA (L) ELEPHANT (L) LION (R) BUSHBUCK (R) SKILPAD (L) IMPALA (R) NJALA (L) ELEPHANT / CYGNESS (R) AQUILA (TERM) IN: (R) KOEDOESNEK (R) RIDGEVIEW (R) MUSKEJAAT (L) ORION (R) NEPTUNE (L) AQUILA SAME AS OUT MANDELA (L) VAN DER WALT (L) SCHEIDING (R) PAUL KRUGER 	IN: (R) EBENHAEZER (R) LAWRIE (L) SIDWELL (L) NIEWENHUIZEN (R) MILLER CLARY (R) VACY LYLE (L) GIMNASIUM / BONESCHANS (R) VACY LYLE (L) VAN NIKKELEN (R) CHROOM (L) PIERING (L) MUSKOWIET (L) DEDEGGERY
STAGES (3): 1. NORTH OF HARMONY 2. STERREWAG GOLF COURSE 3. TERM (C/O AQUILA & NEPTUNE)	<pre>(R) PIROKSEEN (L) ORTHOCLASE (R) BIOTITE (R) AUGITE (L) VISCOUNT / ALOUETTE / ALANDALE (R) BOEING SAME AS OUT MANDELA (L) VAN DER WALT (L) SCHEIDING (R) PAUL KRUGER STAGES (4): 1 NOPEL OF UNEMONY</pre>

SCHOOL: MONUMENT LAER - OKAPI STATION OUT: P. KRUGER (PRETORIUS + SCHOEMAN) P. KRUGER IN: RHODES RAILWAY (L) SCHEIDING (R) P. KRUGER TARRIF: SCHOLAR VOORTREKKERHOOGTE OUT: DRETORIUS (ANDRIES & VD WALT) (L) SCHUBART / POTGIETER (L) OLD JOHANNESBURG ROAD (L) VOORTREKKERHOOGTE -OFF RAMP VOORTREKKER RD (R) DE WET VOORTREKKERWEG / HELWAN (L) (L) VOORTREKKERN
(L) BARDIA
(L) H. POTGIETER
(R) VAN RIEBEECK
(R) H. WILLIAMS
(L) J. JOOSTE
(R) S. SCHOEMAN
(R) F ERNST
(L) A DEFTORTUS A. PRETORIUS H. ALBERTSA T. SMUTS (TERM) (L) (L) ÌŔĺ IN: J. BEKKER T. SMUTS C. BRITS J. BEKKER (L) (R) (L) (L) SAME AS OUT SCHOEMAN (R) PAUL KRUGER (L) STAGES (3): 1. SKIETPOORT 2. C/O HELWAN & SPRINGBOK 3. TERM (C/O SMUTS & C BRITS) SCHOOLS: VOORTREKKERHOOGTE HOTR - J KOK PARATUS LAER - H. WILLIAM ERASMIA 2 OUT: PRETORIUS (PAUL KRUGER & ANDRIES) (R) FAUL KRUGER (R) SKINNER / MITCHELL / OLIEWEN (L) TRANS ORANJE (R) QUAGGA (R) MAIN ROAD (L) HELENA (TERM) IN: (R) ELZINA
(R) ANDRIES DU PLESSIS

4. TERM (C/O BOEING & EBENHAEZER) POTGIETER STREET OUT: PRETORIUS (PAUL KRUGER & ANDRIES) (L) SCHUBART / POTGIETER (L) DEQUAR (TERM) IN: LN: (L) AURORA (L) KLAWER (L) POTGIETER (R) SCHOEMAN (L) PAUL KRUGER STAGE (1): 1. TERM (DEQUAR) VALHALLA OUT: OUT: OUTIONIUS (ANDRIES & VD WALT) (L) SCHUBART / POTGIETER (L) OLD JOHANNESBURG ROAD (R) PAUL KRUGER (L) FJORD (TERM) IN: (R) ANGVICK
(L) FERGUS
(R) BRUARFOSS
(R) FLORA (L) ALARIC (L) KEW (L) BERGEN (R) BRUARFOSS (R) BRUARFOS
(L) IMATRA
(R) OLGA
(L) MYRDAL
(R) CAMPBEL
(L) VIKING
(L) FESTNESS
(L) HUGO
(R) VINSTRA
(L) MACNUS / (L) MAGNUS / BODO (R) FJORD
(R) FJORD
(R) PAUL KRUGER SAME AS OUT
(R) SCHOEMAN
(L) PAUL KRUGER
STAGES (3):
1. SKIETPOORT
2 DAUL KPUCEP

2. PAUL KRUGER 3. TERM (ANGVICK & FJORD) SCHOOLS: SWARTKOPS LAER - VIKING VALHALLA ENG - OLDEN VALHALLA LAER - BOTMA ERASMIA 3 OUT: PRETORIUS (PAUL KRUGER & ANDRIES) (L) PAUL KRUGER (R) SKINNER / MITCHELL (L) QUAGGA (R) 2ND LAUDIUM OFF RAMP (L) 2ND AVE CUPRENE (TERM) IN:

.

CUPRENE (R) 19TH AVE

(L) MAIN ROAD (R) FORTUNA (R) VROLIKSPRUIT (L) VAN LEENHOF (R) EMERALD
(L) BENGAL
(L) HIMALAYA (L) VAN LEENHOF
(L) VAN LEENHOF
(R) MOEDER
(R) ALETTA
(L) WILLEM ERASMUS
(L) MAIN ROAD
(L) QUAGGA
(L) TRANS ORANJE
(R) OLIEWEN / MICHELL
(L) BUITEKANT
(R) SOUTTER / SKINNER
(L) PAUL KRUGER
STAGES (4):
1. C/O MITCHELL & VON WIELLIGH
2. C/O TRANS ORANJE & QUAGGA
3. MAIN & MARTHINUS
4. TERM (C/O WILLEM ERASMUS & HELENA)
SCHOOLS: (R) KATHMANDU (R) BENGAL (L) 1ST AV 1ST AVE QUAGGA (L) QUAGGA (R) MICHELL (L) BUITENKANT (R) SOUTTER / SI (L) PAUL KRUGER SKINNER STAGES (3): 1. C/O MITCHELL & VON WIELLIGH 2. C/O TRANS ORANJE & QUAGGA 3. C/O 2ND AVE & CUPRENE (TERM) SCHOOLS: ERASMIA LAER - ELLI DIE HEUWEL LAER - COBALT SIMON BEKKER LAER - SOUTTER PRETORIA WEST COLLEGE OF ENGINEERING - INDUSTRIAL ROAD WEST PARK 1 WEST PARK 2 OUT: OUTS PRETORIUS (PAUL KRUGER & ANDRIES) PRETORIUS (PAUL KRUGER & ANDRIES) (L) PAUL KRUGER (R) SKINNER / MITCHEL / OLIEWENLAAN (R) POTGIETER (L) CHURCH ISCOR COBALT (L) (T.) (TERM) (R) MICA (L) OLIEWEN / MIDDLE CRESCENT ISKOR (L) (L) INNER CRESCENT (R) VAN DALSEN (R) ROD (L) KRAAI (TERM) IN: TN: ISCOR KRAAI MAHEM (R) BOSBOR (R) (R) REIER
(L) WATERBOK VALK (R) MIDDLE CRESCENT (R) (R) ROD (L) VAL DALSEN ISCOR (L) CHURCH (R) SAME AS OUT SOUTER ĽL) POTGIETER VERMEULEN (R) (L) PAUL KRUGER STAGES (3): 1. C/O MITCHELL & VON WIELIGH 2. C/O TRANS ORANJE & MIDDLE CRESCENT 3. TERM (C/O KRAAI & GIRDER) STAGES (3): 1. WEST OF D.F. MALAN 2. EAST OF TRANS ORANJE 3. TERM SCHOOLS: WESDARY LARB BREEZE 3. TERM SCHOOL: WESPARK LAER - BREEZE KWAGGASRAND LAER - LYSTER KWAGGASRAND SPECIAL SCHOOL ~ PARKIET WEST PARK 7 DANVILLE 1 OUT: OUT: PRETORIUS (PAUL KRUGER & ANDRIES) PRETORIUS (PAUL KRUGER & BOSMAN) (R) POTGIETER (L) CHURCH (R) TRANS ORANJE (L) ASHLEY (R) POTGIETER
(L) CHURCH
(R) ACRIDAN (L) ANTHESIS (L) CYME CRESCENT (R) ALBERTYN (L) VAN DER BERG (TERM) IN: IN: CYME CRESCENT / BERGAMONT VAN DEN BERG (R) STRACHAN (L) MARTINI HENRY (R) VELDKANON / LONGTOM (L) MIKE DU TOIT (R) FESTURA (L) FLINDERSIA (L) FESTURA (L) ATHESIS (R) ACRIDAN SCHNEIDER (R) (L) CHURCH (L) FRONTVUUR POTGIETER VERMEULEN STEYR (L) (R) (R) (R) MIKE DU TOIT (L) NORDENFELT ARMSTRONG (L) MARTINI HENRY (R) STRACHAN (T.)

(R) VAN JAARSVELD
(R) ALBERTYN SAME AS OUT STAGES (3): 1. D.F. MALAN 2. C/O KERK & TRANS ORANJE 3. TERM (C/O ALBERTYN & VD BERG) STAGES (4): 1. D.F. MAI MALAN 2. TRANS ORANJE 3. AGRIDAN 4. TERM SCHOOLS: BURGER RIGHT LAER - FREDRIK ELANDSPOORT HOTR - ALBERTYN PRETORIA WES HOTR - NIC VAN VUUREN GENL. BEYERS LAER - DELANEY DANVILLE 2 DANVILLE 3 U OUT: OUT : PRETORIUS (PAUL KRUGER & BOSMAN) PRETORIUS (PAUL KRUGER & BOSMAN) RETORIUS (PAUL KRUG (R) POTGIETER (L) CHURCH (R) TRANS ORANJE (L) ASHLEY (R) DAN (R) FERRIS (R) VAN BROEKHUIZEN (R) OCLEB (R) POTGIETER (L) CHURCH (R) VON MOLLENGRAAF (TERM) (R) OSLER (R) MARSBURG (L) MORKEL PRETORIA WEST HOSPITAL (TERM) IN: IN: (R) LIEVAART SAME AS OUT (R) VON MOLLENGRAAF (L) CHURCH SAME AS OUT(R) VON MOPTA WEST HOSPITAL(R) VON MO(L) SYTZE WIERDA(L) CHURCH(L) SYTZE WIERDA(L) POTGIN(L) MORKEL STREET EAST(R) VERMEN(R) STAATSARTILLERIE, SOUTH, WEST AND NORTH ALONGCUMPLE WIERDA (L) POTGIETER (R) VERMEULEN (R) MORKEL STREET (L) POTGIETER (R) VERMEULEN (R) VERMESTER STAGES (3): 1. D.F. MALAN 2. TRANS ORANJE & DAN ROAD 3. TERM (PRETORIA WEST HOSPITAL) STAGES (2): 1. D.F. MALAN 2. TERM (VON MOLLENGRAAF) SCHOOL: WESTERLIG LAER - MARSBURG DANVILLE 4 PRETORIUS (PAUL KRUGER & BOSMAN) (R) POTGIETER (L) CHURCH (R) TRANS ORANJE DANVILLE 5 PRETORIUS (PAUL KRUGER & BOSMAN) (R) POTGIETER (L) CHURCH (R) TRANS ORANJE (L) ASHLEY (R) DAN (P) FERRIS (R) TRANS (R) DAN (R) FERRIS (R) VAN BROEKHUIZEN (R) OSLER (R) FERRIS (R) VAN BROEKHUIZEN (R) MARSBURG (L) BREWIS (TERM) (L) OSLER (R) MARSBURG (L) MORKEL (TERM) (L) STAATSARTILLERIE (R) BERGARTILLERIE IN: IN: (R) PAUL ROOS GIDEON SCHEEPERS (L) (R) MORKEL (R) MARSBURG (L) GRUNBERG (L) HOFFMAN SAME AS OUT POTGIETER (R) BERGARTILLERIE (L) (Ľ) V DAM (R) VERMEULEN NORMAN EATON (L) (R) TOM CLARIDGE NORMAN EATON (R) (R) MORKEL (L) JAN HENKELMAN (L) CHARLES OBERMEYER (R) DIPLOMANDI (R) STAATSARTILLERIE (L) MORKEL (L) MORKEL STAGES (3): 1. WEST OF D.F. MALAN 2. TRANS ORANJE 3. TERM (MORKEL) STAGES (3): 1. WEST OF D.F. MALAN 2. TRANS ORANJE 3. TERM (C/O BREWIS & PAUL ROOS)

TUTNE 1 OUT: PRETORIUS (PAUL KRUGER & BOSMAN) (R) POTGIETER (L) CHURCH (R) D.F. MALAN (L) VAN DER HOFF (L) SCHURMANNS (L) LOTTY OUT: (L) LOTTY (R) WEIR TUIN (L) (R) LOUISE (L) DIAMOND (TERM) IN: DIAMOND (R) MINERAL
(R) KOPPER
(R) LOUISE SAME AS OUT CHURCH (L) POTGIETER (R) VERMEULEN (R) ANDRIES (R) PRETORIUS STAGES (3): 1. D.F. MALAN 2. BREMER 3. TERM (DIAMOND STR) SCHOOLS UTUINE LAER TUINE HOTR BOOYSENS OUT: PRETORIUS (PAUL KRUGER & BOSMAN) (R) POTGIETER (L) CHURCH (R) D.F. MALAN (L) VAN DER HOFF (L) HENDRIK (L) JENNINGS (R) REDLINGHUYS (L) VAN RIEBEECK CLAREMONT ĹГ) (R) MARKET (R) PLAAS(L) BOEKENHOUTKLOOF (R) LUDERITZ (TERM) IN: (L) BEACON (L) ATTIE BOEKENHOUTKLOOF SAME AS OUT STAGES (3): 1. D.F. MALAN 2. CLAREMONT 2. DA GAMA 3. TERM (C/O BOEKENHOUTKLOOF &LUDERITZ 3. TERM (C/O IRVINE & FELIX) SCHOOLS: BOOYSENS LAER - ATTIE HERCULES HOWER - RIBBENS SCHOOLS: BOOYSENS LAER - ATTIE HERCULES HOTR - RIBBENS GENL. NIC SMIT - PRETORIA HERMANSTAD LAER - HENDRICKS MOUNTAIN VIEW 2 VERMEULEN (PAUL KRUGER & BOSMAN) (L) PAUL KRUGER (L) FRANZINA (R) SMOOK (L) BOOYSENS (R) BRUINS / BURLINGTON (R) GREEN (R) GREEN LAMBERT (L) LEE(L) DENYSCHEN (R) BARNATO (L) DAPHNE (L) DANIEL (TERM)

TUINE 2 OUT: OUT: PRETORIUS (PAUL KRUGER & BOSMAN) (R) POTGIETER (L) CHURCH (R) D.F. MALAN (L) VAN DER HOFF (L) SCHURMANNS (R) ALTER (L) FRNEST (L) ERNEST (R) TUIN (L) COMERCIAL (L) LUDERITZ (TERM) IN: LUDERITS (R) HJALMAR(R) THEO SLABB(R) COMMERCIAL THEO SLABBERT SAME AS OUT CHURCH (L) POTGIETER (R) VERMEULEN
 (R) ANDRIES
 (R) PRETORIUS STAGES (3): 1. D.F. MALAN 2. BEZUIDENHOUT STR 3. TERM (LUDERITZ) 3. TERM SCHOOLS TERM (LUDERITZ) TUINERAND LAER TUINE TEGNIES HO_{TR} MOUNTAIN VIEW 1 OUT: PRETORIUS (VAN DER WALT & (R) POTGIETER (L) CHURCH (R) D.F. MALAN (L) MOOT (R) REDELINGHUYS / KEYTER (L) HENRY NOURSE (L) DE VILLIERS (R) FRIEDA (R) DORP (L) SEATTLE PRETORIUS (VAN DER WALT & ANDRIES) SEATTLE (L) (R) DUNEDIN (R) ENTERPRISE (R) DORP KAREL TRICHARDT (L) FELIX (L) IRVINE (TERM) (R) IN: (R) MERWEDE (R) IVOR (R) FELIX (L) KAREL TRICHARDT MOUNTAIN VIEW 4 VERMEULEN (PAUL KRUGER & BOSMAN) (L) PAUL KRUGER (L) FRANZINA (R) SMOOK (L) BOOYSENS (R) BRUINS / BURLINGTON (R) GREEN (L) MORGAN (L) FRANKEN (L) FRANKEN (L) LAMBERT LEE (TERM)

IN: IN: DANIEL LAMBERT LEE (R) DENYSSEN (R) GREEN SAME AS OUT PAUL KRUGER VERMEULEN (R) SANNASPOS (R) JACOBSDAL (L) BREMER (R) BELMONT (L) (R) ANDRIES (L) DAPHNE (R) PRETORIUS (R) BARNATO SAME AS OUT PAUL KRUGER VERMEULEN (L) (R) VERMEULEN
(R) ANDRIES
(R) PRETORIUS
STAGES (3):
1. MALHERBE
2. H VAN VUUREN
3. TERM (DANIEL)
SCHOOLS:
(ADITAL DARK PRI STAGES (2): 1. MALHERBE 2. TERMS (LAMBERT LEE) SCHOOLS: CAPITAL PARK PRIMARY LANGENHOVEN HOTTR LANGENHOVEN CAPITAL PARK PRIMARY HILLVIEW HIGH SAAMSPAN SUIDERBERG CAPITAL PARK PRETORIA NORTH VIA PTA ACADEMIC HOSPITAL OUT: OUT: OULTORIUS (PAUL KRUGER & ANDRIES) (R) BOSMAN (R) VERMEULEN (L) PAUL KRUGER (R) BOOM (L) COUNDANCERES VERMEULEN (PAUL KRUGER & BOSMAN) (L) PAUL KRUGER (L) FLOWER 4TH AVE (TERM) R (L) SOUTPANSBERG
(L) DR SAVAGE
(L) VOORTREKKER
(L) SOLOMON FRANZINA (L) (R) 5TH AVE (A) BOOYSENS (L) KEET (L) KEET
(L) F. NICHOLSON
(R) PAUL KRUGER
(R) R. DE BEER
(L) JAN VAN RIEBEECK
(R) SUIDER
(R) EEUFEES
(L) DEFEIDENT CONTACT PRESIDENT STEYN (L) (R) HORN (L) WONDERBOOM IN: IN: FLOWER (L) EARL PRESIDENT STEYN (R) 1ST AVE (L) (R) TROUW (R) 7TH AVE SAME AS OUT PRINSLOO (R) 7TH AVE
(R) FLOWER
(L) PAUL KRUGER
STAGES (2):
1. MALHERBE
2. TERM (L) PRINSLOO (R) PRETORIUS STAGES (3): 1. HOSPITAL 2. VAN RENSBURG 3. TERM (C/O WONDERBOOM & DEETLEFS) SCHOOL: GENL. J. PIENAAR LAER - VAN HEERDEN PRETORIA NORTH 1 PRETORIA NORTH 2 FRETORIUS (PAUL KRUGER & ANDRIES) (R) BOSMAN (R) VERMEULEN OUT: OUT: PRETORIUS (PAUL KRUGER & ANDRIES) (R) BOSMAN (R) VERMEULEN PRETORIUS (L) PAUL KRUGER (R) RACHEL DE BEER (L) JAN VAN RIEBEECK (R) SUIDER (L) PAUL KRUGER (R) RACHEL DE BEER / BRITS FRANCOIS (R) (L) SERVICE ROAD (TERM) WEST BRITS (R) (L) TOLBOS (L) (R) NUNANDA (L) OXALIS (L) BERG (R) GRYSDUIKER

(R) FLORAUNA (TERM) IN: IN: (R) (R) MAKKIE KAMDEBO (R) LUCAS MEYER (R) BERG PRUINOSA (L) OXALIS (L) (R) SAME AS OUT CILLIARIS (R) (L) BLOU AALWYN VERECUNDA (R) PRETRICOLA (ь) ANGELICA (R) (R) CASTANEA LENEATA (L) VAANDRAGER (R) BARBARA (L) FRANCOIS (L) BRITS SAME AS OUT STAGES (3): STAGES (3): 1. MALHERBE MALHERBE 2. VAN RENSBURG VAN RENSBURG TERM (C/O FLORAUNA & BERGVOLKIES) 3. TERM (EAST OF MAKKIE) SCHOOLS PROSPECTUS NOVUS - PAUL KRUGER DANIE MALAN LAER - KOOS DE LA REY PRETORIA NOORD HOTR - EUFEES PRETORIA NORTH 3 PRETORIUS (PAUL KRUGER & ANDRIES) (R) BOSMAN (R) VERMEULEN PRETORIA NORTH 4 OUT: PRETORIUS (PAUL KRUGER & ANDRIES) (R) BOSMAN (R) VERMEULEN PAUL KRUGER (L) PAUL KRUGER (L) (R) RACHEL DE BEER (R) EEUFEES (R) RACHEL DE BEER (R) DANIE THERON EEUFEES PRESIDENT STEYN WONDERBOOM (L) (T.) (R) BAKENKLOOF HORN (R) WONDERBOOM (TERM) PAGEL (TERM) (L) (L) IN: IN: (R) EARL (L) EARL PRESIDENT STEYN GWENDOLEN (L) (Ľ) SAME AS OUT FAY (L) AMELIA EARL (L (R) PAGEL SAME AS OUT STAGES (3): STAGES (3): 1. MALHÈRÉE 1. MALHERBE 2. VAN RENSBURG 3. TERM (C/O PAGEL & EARL) 2. VAN RENSBURG 3. TERM (C/O WONDERBOOM &DEETLEFS) SCHOOLS: SCHOOLS: GERRIT MARITZ HOTR - DAAN DE WET NEL RACHEL DE BEER LAER - WONDERBOOM VOORTREKKER EEUFEES LAER - PRES. STEYN THE ORCHARDS 1 OUT: DEPARTS IN PRETORIUS BETWEEN ANDRIES AND V/D WALT VIA PRETORIUS (R) PORTCLETER THE ORCHARDS 2 OUT: DEPARTS IN PRETORIUS BETWEEN ANDRIES AND VAN DER WALT VIA PRETORIUS (R) PORTGIETER (R) POTGIETER (L) CHURCH (R) DF MALAN DRIVE FURTHER THE SAME CHURCH (Ļ) (R) DF MALAN DRIVE FURTHER THE SAME IN AN OPPOSITE DIRECTION VIA ROUTE (2) IN AN OPPOSITE DIRECTION UP TO THE C/O HULTON AND DOREEN THEN FURTHER OUT VIA ROUTE (1) IN: FROM DAAN DE WET NEL JUST WEST OF RENE, VIA DAAN DE WET NEL,
(L) THERON, NISSAN CLUB
(L) DAAN DE WET NEL
(L) DAAN DE WET NEL IN: FROM DOREEN JUST SOUTH OF HULTON-, VIA DOREEN EERSTE (R) (R) BOSHOFF (L) JENSEN (R) ADKINS JO ROOS SEYMORE (R) (R) KRUGER (R) BOSHOFF (L) (ь) KIRKNESS (L) EERSTE (R) DIEFFENBACHIA (R) DOREG (ц) WOLAMARANS (R) BOSMAN (L) DORFLING (L) HEINRICH (R) JENSEN-HULTON (L) BRITS (R) ORANGE (R) MABOPANE RD DF MALAN CHURCH, TO CITY (L) GARDEN (R) FAIRWOOD (T.) (T.)

(R) HULTON
(L) RIBBON
(L) WIECHERS
(R) RIBBON
(R) DEEKS
(R) HULTON
(R) DOREEN
(L) BRITS RD
(R) MABOPANE/RD
(R) DF MALAN CHURCH STRE CHURCH STREET TO CITY STAGES (4) 1. DOREEN & LYNN RD CITY THERESAPARK OUT: THE SAME IN AN OPPOSITE DIRECTION

- IN: FROM WATERBOK VIA (R) BONTBOK (R) GREYHOUND (R) GREAT DANE (L) BOKSER (L) WATERBOK (L) DAAN DE WET NEL, (L) WILLEM CRUYWAGEN (L) DAPHNE (R) DOLFYN (L) PANGOLIN (R) PORCUPINE (L) GRYSBOK WATERBOK (L) BOKMAKIERIE (R) (R) BARBARA (R) LEOPARD WATERBOK (L) BRITS MABOPANE (R) (L)
- STAGES (4): CITY

DOORNPOORT 1 OUT: PRETORIUS (VAN DER WALT & ANDRIES) (R) BOSMAN (R) VERMEULEN (L) PAUL KRUGER (R) WARMBATHS ROAD (L) ZAMBESI (L) VINKO (R) LUCE (L) KONAVLE (R) NERINA (R) BABIANA OUT: (R) BABIANA (R) POINTSETTIA (L) RUSPOLIA (L) ZAMBESI (L) VERONICA (R) 6TH ROAD (L) DR SWANEPOEL (L) AMANDELBOOM (R) WATTLE

STAGES (4) 1. WONDERPARK SHOPPING CENTRE 2. 2. CITY WONDERBOOM 1 PRETORIUS (PAUL KRUGER & ANDRIES) (R) BOSMAN (R) VERMEULEN (L) PAUL KRUGER (R) WARMBATHS ROAD (D) 74MBEST CITY

- ZAMBESI (R)

- (L) PARSLEY (R) ROSEMARY (R) GEORGE ANTON / MARICO (L) MIRIANA (R) STEENBRAS

- (L) ORSULA (R) ROELOE
- (L) WATSONIA (L) JAN BANTJIES
- (L) H.O. MONNIG CRESCENT (TERM)
- IN: H.O. MONNIG CRESCENT JAN BANTJIES 0

R)	JAN I	JAN	CJIE
	SAME	AS	OUT

STAGES (3): 1. MALHERBE 2. VAN RENSBURG 3. TERM (H.O. MONNIG CRESCENT) SCHOOL: STEPHANUS ROOS LAER - ANTUN DOORNPOORT 2 OUT: OUT: PRETORIUS (VAN DER WALT & ANDRIES) (R) BOSMAN (R) VERMEULEN (L) PAUL KRUGER (R) WARMBATHS ROAD (R) BRAAM PRETORIUS MARIJA (L) (R) ZAMBESI (L) VERONICA (R) 6TH ROAD DR SWANEPOEL (L) AMANDELBOOM (TERM) (R)

(L) KATJIE PIERING
(R) FOX GLOVE
(L) AIRPORT
(R) OLIENHOUTBOOM (TERM) IN: (L) PEERBOOM ÌΤ) DENNEBOOM (L) AIRPORT SAME AS OUT STAGES(4): 1. MALHERBE 2. VAN RENSBURG 3. C/O 6TH ROAD & VERONICA 4. TERM (OLIENHOUTBOOM) SCHOOL: MONTANA HOTR - DR SWANEPOEL WONDERBOOM 3 OUT: OUT: PRETORIUS (PAUL KRUGER & ANDRIES) (R) BOSMAN (R) VERMEULEN (L) PAUL KRUGER (R) LAVENDER (R) BRAAM PRETORIUS (L) GRYSHOUT (R) KABEROE (L) GERANTUM (L) GERANIUM (R) GRANAAT (L) VERONICA (R) STEPHAN (R) DR VAN MERWE (L) BRAAM PRETORIUS (R) ENKEL DORING (L) BESEMBESSIE (TERM) IN: BESEMBESSIE (L) EAGLE (L) BRAAM PRETORIUS (L) VISVANGER (R) BESEMBESSIE (R) PAUL KRUGER (L) VERMEULEN (R) ANDRIES (R) PRETORIUS STAGES (4): (A) MALHERBE
(B) VAN RENSBURG
(C) VERONICA
(D) BESEMBESSIE (TERM) SCHOOLS: LANGENHOVEN HOTTR CAPITAL PARK PRIMARY WONDERBOOM LAER OVERKRUIN HOTTR MAGALIESKRUIN LAER WONDERBOOM SOUTH 19 OUT: ANDRIES (VERMEULEN & CHURCH) ANDRIES (VERMEUL) (L) SCHOEMAN (L) VAN DER WALT (R) BOOM (L) SOUTPANSBERG (L) DR SAVAGE (L) VOORTREKKERS (R) DE REEP DE BEER 9TH AVENUE (R) (T.)

IN: (L) DOVEA (R) ROOIHOUTSINGEL (L) OLINIA (L) OLINIA (R) ROOIHOUTSINGEL (R) CEIBA (L) DR VD MERWE / GONUBIE (L) ALECTRA (R) EMEX (L) DR VD MERWE SEDGE (R) (Ľ) BRACHEN SINGEL (R) DOVEA (L) AMANDELBOOM SAME AS OUT STAGES (4): STAGES (4): 1. MALHERBE 2. VAN RENSBURG 3. C/O 6TH ROAD & VERONICA 4. TERM (AMANDELBOOM) WONDERBOOM 4 WONDERBOOM 4 OUT: PRETORIUS (PAUL KRUGER & ANDRIES) (R) BOSMAN (R) VERMEULEN (L) PAUL KRUGER (R) LAVENDER (L) WARMBATHS ROAD (R) BRAAM PRETORIUS (L) GRYSHOUT (R) KABEROE (L) GERANIUM (R) GRANAAT (R) (T.) GRANAAT (L) VERONICA (R) ZAMBEZI (L) ENKELDOORN (R) TUIN DORP (L) LOUIS RIVE (R) HOAL (TERM) IN: (R) JOHN HOLLAND (R) ROOIBOS LOUIS RIVE (L) (R) PAUL KRUGER (L) VERMEULEN
 (R) ANDRIES
 (R) PRETORIUS STAGES (4): (A) MALHERBE (B) VAN RENSBURG (C) VERONICA/STEPHAN (D) TERM (HOAL) MAYVILLE OUT: VERMEULEN (PAUL KRUGER & BOSMAN) (L) PAUL KRUGER (R) BOOYSENS (L) KEET (L) F NICOLSON (R) 5TH AVENUE (R) NAUDE (L) 6TH AVENUE (L) 6TH AVE (L) DE BEER **6TH AVENUE**

(R) LOMBARD / 10TH AVE (TERM) IN: (R) DE BEER (L) VOORTREKKER (R) H.F. VERWOERD SAME AS OUT (L) PRINSLOO (R) PRETORIUS STAGES (2): 1. H.F. VERWOERD HOSPITAL 2. TERM (10TH AVENUE) SCHOOLS: IONA CONVENT - VOORTREKKER WONDERBOOM HOTR - LOMBARD HOSPITAL 19 OUT: ANDRIES (VERMEULEN & CHURCH) (L) SCHOEMAN (L) VAN DER WALT (R) BOOM (L) SOUTPANSBERG (L) DR SAVAGE (TERM) IN: DR SAVAGE (TERM) IN: STAGES (1): 1. H.F. VERWOERD HOSPITAL RIETFONTEIN 21 OUT: ANDRIES (VERMEULEN & CHURCH) (L) SCHOEMAN (L) VAN DER WALT (R) PRETORIUS

RIETFONTEIN 21 OUT: ANDRIES (VERMEULEN & CHURCH) (L) SCHOEMAN (L) VAN DER WALT (R) VERMEULEN (L) BEATRIX / VOORTREKKER (R) FREDERIKA (L) 13TH AVENUE (R) SWEMMER (L) 14TH AVENUE (R) MEYER (L) 14TH AVENUE (R) MEYER (R) CODONIA (L) WALTER (L) DARLING (R) BERYER (R) OOIEVAAR (L) VARING (R) BERGAREND KOEKOEK (TERM) IN: SAME AS OUT 13TH AVENUE (R) MICHAEL BRINK (L) H.F. VERWOERD / HAMILTON (R) PRETORIUS STAGES (3): 1. ANNIE BOTHA 2. 24TH AVENUE .3. TERM (C/O BERGAREND & KOEKOEK) SCHOOLS: WONDERBOOM SUID LAER - 12TH AVENUE RIETFONTEIN NOORD LAER - MEYER EBEN SWEMMER LAER - 13TH AVENUE MOREGLOED 1 OUT: ANDRIES (VERMEULEN &CHURCH) (L) SCHOEMAN

(L) 5TH AVENUE (TERM) IN: (L) 5TH AVENUE SAEM AS OUT 1. MALHERBE 2. TERM (C/O 5TH AVE & DE BEER) SCHOOLS: STAGES (2): BOEREFORD LAER - DE BEER ELOFFDAL LAER - FRANZINA MAYVILLE LAER - LOUIS TRICHARDT WONDERBOOM SOUTH 20 OUT: ANDRIES (VERMEULEN & CHURCH) ANDRIES (VERMEULEN & C (L) SCHOEMAN (L) VAN DER WALT (R) BOOM (L) SOUTPANSBERG (L) DR SAVAGE (L) VOORTREKKERS (R) DE BEER (R) 20TH AVENUE (TERM) IN: IN: 20TH AVENUE (R) ROOTMAN (R) 19TH AVENUE (L) DE BEER (L) VOORTREKKERS (L) VOORTREKKERS
(R) H.F. VERWOERD SAME AS OUT
(L) PRINSLOO
(R) PRETORIUS
STAGES (2):
1. H.F. VERWOERD HOSPITAL
2. TERM (20TH AVENUE)
WAVERLEY 6 OUT: ANDRIES (VERMEULEN & CHURCH) (L) SCHOEMAN (L) VAN DER WALT (R) VERMEULEN (L) BEATRIX / VOORTREKKERS (R) HERTZOG (L) CODONIA (R) STARKEY (L) TRUMPER (R) LAWSON
(L) DARLING
(R) KOEKOEK BERGAREND (TERM) IN: SAME AS OUT (L) H.F. VERWOERD / HAMILTON (R) PRETORIUS STAGES (3): 1. ANNIE BOTHA 2. 24TH AVENUE 3. TERM (C/O KOEKOEK & BERGAREND)

2. 24TH AVENUE 3. TERM (C/O KOEKOEK & BERGARENI SCHOOL: MAGALIES - 21ST AVENUE TOTIUSDAL LAER - CUNNINGHAM VOORPOS LAER - CUNNINGHAM OOS MOOT HOTR - HAARHOFF MOREGLOED 2 OUT: ANDRIES (VERMEULEN & CHURCH) (L) SCHOEMAN

(L) VAN DER WALT
(L) BEATRIX / VOORTREKKERS
(R) BEN_SWART_____ ERFURT (TERM) IN: SAME AS OUT (L) H.F. VERWOERD / HAMILTON (R) PRETORIUS STAGES (3): 1. ANNIÈ BOTHA 2. WEST OF 24TH AVE 3. TERM (C/O BEN SWART & ERFURT) VILLIERIA 2 OUT: ANDRIES (VERMEULEN & CHURCH) ANDRIES (VERMEULEN & CHURG (L) SCHOEMAN (L) VAN DER WALT (R) VERMEULEN (L) BEATRIX / VOORTREKKER (R) FREDERIKA (R) FRATES (L) MICHAEL BRINK (R) BLOU BOKKIE (L) ELAND (TERM) TN. IN: ELAND ELAND (R) BLESBOK (R) KOEDOE (R) ROOIBOK (L) ELAND (R) BLOU BOKKIE (L) MICHAEL BRINK (L) H.F. VERWOERD / HAMILTON (R) PRETORIUS STACES (3): (R) PRETORIOS STAGES (3): 1. ANNIE BOTHA 2. 33RD AVE 3. TERM (C/O BLESBOK & ELAND) QUEENSWOOD OUT: ANDRIES (VERMEULEN & CHURC (L) SCHOEMAN (L) VAN DER WALT (R) VERMEULEN (L) BEATRIX / VOORTREKKER (R) JACOB / PIERNEEF (R) STEAD (L) DORMER IN: ANDRIES (VERMEULEN & CHURCH) IN: DORMER (L) MILDRED (R) MEARA (R) DUNSTAN (R) WEBB (R) STEAD (L) DIFENSE (L) STEAD
(L) PIERNEEF/JACOBS
(L) 14TH AVE
(R) ADCOCK
(L) H.F. VERWOERD / HAMILTON
(R) PRETORIUS
STAGES (3):
1 ADDITE BOTHA 1. ANNIE BOTHA 2. 34TH AVE 3. TERM (C/O STEAD & DORMER) EASTLYNNE 1 OUT: VERMEULEN (PAUL KRUGER & BOSMAN) (L) BEATRIX (R) SOUTPANSBERG (L) C.R. SWART R(R) LYNETTE (L) ANA WILSON (L) ANA WILSON

(AFTER SUBWAY) IN: SAME AS OUT (R) MICHAEL BRINK (L) H.F. VERWOERD / HAMILTON (R) PRETORIA STAGES (4): 1 ANNIE BOTHA 1. ANNIE BOTHA 2. WEST OF 24TH AVE 3. C/O BEN SWART & ERFURT 4. TERM (CRESWELL, AFTER SUBWAY) VILLIERIA 3 OUT: ANDRIES (VERMEULEN & CHURCH) (L) SCHOEMAN (L) VAN DER WALT (R) VERMEULEN (L) BEATRIX / VOORTREKKERS (R) FREDERIKA (R) FRATES (L) MICHAEL BRINK (R) GRANT (TERM) IN: GRANT GRANT (L) IRVING (L) MULLER / COX (L) CRAGG (R) BARRETT (R) GRANT (L) MICHAEL BRINK (L) H.F. VERWOERD / HAMILTON (R) PRETORIUS GTACES (3): STAGES (3): 1. ANNIE BOTHA 2. 33RD AVE 3. TERM (C/O GRANT & BARRETT)

EASTLYNNE 2 OUT: VERMEULEN (PAUL KRUGER & BOSMAN) (L) BEATRIX (R) SOUTPANSBERG / WILKINSON (L) GANE (L) HASTIE (R) RAYNER

(R) STORMVOTL (L) BAVIAANSPOORT (R) STEGMAN (TERM) (T.) BELLIS CR SWART (R) (R) LYNETTE ANNA WILSON (L) STORMVOTL HANS COVERDALE WEST (R) (L) HANS COVERDALE WEST ST JOSEPH HANS COVERDALE EAST JOHN SIDNEY HANS COVERDALE WEST (R) (L) (L) (R) ROOTS (R) COVERDALE NORTH (L) SOUTRIVIER (TERM) IN: IN: SOUTRIVIER STEGMAN (R) SPITFIRE (R) HANS COVERDALE NORTH (R) TORTELDIUF (R) SWAAN (L) SUIKERBEKKIE / LANHAM SAME AS OUT (L) HAMILTON (R) PRETORIUS STAGES (4):STAGES (4):1. SOUTPANSBERG & HAMILTON1. SOUTPANSBERG & HAMILTON2. CLAPHAM HIGH SCHOOL2. SOUTPANSBERG WEST OF STEAD3. C/O ANNA WILSON & STORMVOTL3. STORMVOTL & N1-HIGHWAY4. TERM (STEGMAN & BAVIAANSPOORT)4. SOUTRIVIER & SPITFIREON CONDITION THAT THE DRIVER SHALL IN HIS/HER POSSESSION CARRY A VALIDPASSENGER LIABILITY INSURANCESHOWING OF BUS TARIFFS SHOWING OF BUS TARIFFS TARIFF STAGE LUGGAGE/CHILDRED OLDER THAN 4 YEARS/UNDER 13 YEARS R1.25 STAGE 1 R2.20 R3.15 STAGE STAGE 3 STAGE 4 R4.00 STAGE R4.80 COUPONS R35.00 STAGE STAGE 1 R50.00 R64.00 STAGE 3 R74.00 STAGE 4 TRIP TICKETS STAGE 1 STAGE 2 R64.00 R91.00 R115.00 STAGE 3 R133.00 STAGE 4 SCHOLOR TRANSPORT COUPONS R19.00 SCHOLAR SCHOLAR TRANSFER MONTHLY TICKETS OFF-PEAK MONTHLY MONTHLY TICKETS DIVERSE ITEMS R30.00 TICKETS (60+) R46.00 R138.00 WITHDRAWAL OF IDENTITY COUPONS R1.05 TIME TABLE LOST PROPERTY R1.60 R0.55 GRANTS BUS GRANTS BUS DISABLED PERSONS AND ELDERLY PERSONS OLDER THAN 68 YEARS THE CONVEYANCE OF: CHARTER TYPE SERVICE: NATIONAL ROUTE CODE: BOARD ROUTE CODE: BOARD ROUTE CODE: 8946540 DESTINATION: TO POINTS WITH A COMMON DESTINATION WITHIN THE BOUNDARIES OF THE REPUBLIC OF SOUTH AFRICA AND BACK TO POINTS WITHIN THE PROVINCE OF GAUTENG ORIGIN: FROM POINTS SITUATED WITHIN THE PROVINCE OF CONTRACT GAUTENG ORIGIN: FROM POINTS SITUATED WITHIN THE PROVINCE OF GAUTENG DESCRIPTION: TRIPS MUST BE BETWEEN POINTS SITUATED WITHIN THE PROVINCE OF GAUTENG TO POINTS WITH A COMMON DESTINATION WITHIN THE BOUNDARIES OF THE REPUBLIC OF SOUTH AFRICA AND THE SAME GROUP BACK TO THE STARTING POINTS WITHIN THE PROVINCE OF GAUTENG TIME TABLES: PRE-ARRANGED TRIPS SERVICE CONDITIONS IMPOSED BY THE BOARD: ** THIS OPERATING LICENCE IS SUBJECT TO ALL THE RELEVANT PROVISIONS OF THE GAUTENG PUBLIC PASSENGER ROAD TRANSPORT ACT 7 OF 2001, THE GAUTENG PUBLIC PASSENGER ROAD TRANSPORT REGULATIONS OF 2002, THE NATIONAL LAND TRANSPORT TRANSITION ACT 22 OF 2000,NATIONAL ROAD TRAFFIC ACT 93 OF 1996, REGULATIONS IN TERMS OF NATIONAL ROAD TRAFFIC ACT, 1996 AND ALL BY-LAWS RELEVANT TO THE LOCAL AUTHORITIES WHERE THE OPERATOR OPERATES.

No. 35484 **39**

 * A VALID CERTIFICATE OF FITNESS (COF) MUST BE SUBMITTED TO THE BOARD ON AN ANNUAL BASIS ONE YEAR FROM THE DATE OF ISSUE.
 * THE VEHICLE THAT WAS APPROVED FOR THE OPERATIONS MAY NOT BE ALTERED WITHOUT BOARDÆS APPROVAL
 * THE PERMIT HOLDER SHALL HAVE PUBLIC PASSENGER LIABILITY INSURANCE IN SUCH AMOUNTS AS DETERMINED BY THE BOARD, WHICH SHALL BE VALID FOR THE DURATION OF THE PERIOD OF THE OPERATING LICENCE AND WHICH SHALL BE AVAILABLE IN THE VEHICLE FOR INSPECTION AT ALL TIMES
 * THE DISTINGUISHING MARK ISSUED WITH THE OPERATING LICENCE MUST BE DISPLAYED ON THE VEHICLE AT ALL TIMES IN THE MANNER PRESCRIBED.
 * THE DRIVER OF THE VEHICLE MUST BE IN POSSESSION OF A VALID PROFESSIONAL DRIVING PERMIT (PRDP).
 * THIS SERVICE IS FOR THE CONVEYANCE OF GROUPS OF PASSENGERS ON PRE-ARRANGED TRIPS INCLUDING SPECIAL EVENTS WITH A CHAUFFER DRIVEN VEHICLE.
 * A "SPECIAL EVENT" MEANS A CULTURAL, MARRIAGE, FUNRALS, RELIGIOUS, SPORTING (SUPPORTERS OR PARTICIPANTS), RECREATIONAL EVENT, OR ANY ENTERTAINMENT, CONFERENCE, EXHIBITION OR SHOW, WHICH IS TO OCCUR OR BE HELD ON A SPECIFIC DAY OR A NUMBER OF SPECIFIC CONSECUTIVE DAYS AT A PREDETERMINED VENUE OR VENUES;
 * THE VEHICLE MUST BE MARKED IN THE PRESCRIBED MANNER.
 * IN THE CASE OF A LONG DISTANCE SERVICE THE HOLDER MUST KEEP IN THE VEHICLE AND COMPLETE A PASSENGER LIST AS PRESCRIBED. (NAME OF PASSENGER, CONTACT PERSON, CONTACT NUMBER AND ADDRESS) THE AUTHORITY AND CONDITIONS MUST BE DISPLAYED WITHIN THE VEHICLE
 OP.8387948. (2) A CLASS CAB TRAVEL AND TOURS CC UD NO 199804693823 (3) OP.8387948. (2) A CLASS CAB TRAVEL AND TOURS CC ID NO 199804693823. (3) DISTRICT: PRETORIA. POSTAL ADDRESS: P.O.BOX 11809, THE TRAMSHED, PRETORIA, 0126. (4) NEW APPLICATION. (5) 5 X 4 PASSENGERS. (6) THE CONVEYANCE OF OTHER. (7) AUTHORITY: THE CONVEYANCE: METERED TAXI SERVICE. NATIONAL ROUTE CODE: DODE: B046307 NATIONAL ROUTE CODE: BOARD ROUTE CODE: 8946397 AREA OF OPERATION: MUNICIPAL BOUNDARY OF THE CITY OF TSHWANE DESTINATION: TO ANY WHERE IN THE REPUBLIC OF SOUTH AFRICA. ORIGIN: THE OPERATOR SHALL BE ENTITLED TO COMMENCE HIS/HER JOURNEY FROM THE HOLDING AREA AT PRETORIA STATION (CNR.PAUL KRUGER AND SCHEIDING STREETS). DESCRIPTION: MAY STAND FOR HIRE AT A RANK AS DEFINED ABOVE AND IS AVAILABLE FOR HIRE BY HAILING, BY TELEPHONE OR BY ANY OTHER COMMUNICATION IN THE TSHWANE AREA. TSHWANE AREA. TIME-TABLE: NOT APPLICABLE SERVICE CONDITIONS IMPOSED BY THE BOARD: 1. THIS OPERATING LICENSE IS SUBJECT TO ALL THE RELEVANT PROVISIONS OF THE GAUTENG PUBLIC PASSENGER ROAD TRANSPORT ACT 7 OF 2001, THE GAUTENG PUBLIC PASSENGER ROAD TRANSPORT REGULATIONS OF 2002, THE NATIONAL LAND TRANSPORT TRANSITION ACT 22 OF 2000, NATIONAL ROAD TRAFFIC ACT 93 OF 1996, REGULATIONS IN TERMS OF NATIONAL ROAD TRAFFIC ACT, 1996 AND ALL THE RELEVANT LOCAL AUTHORITIES' BY-LAWS WITHIN THE APPLICANT'S AREA OF OPERATION. 2. A VALID CERTIFICATE OF FITNESS (COF) MUST BE SUBMITTED TO THE BOARD ON ANNUAL BASIS, THAT IS, ONE YEAR FROM THE DATE OF ISSUE. 2. A VALID CERTIFICATE OF FITNESS (COF) MUST BE SUBMITTED TO THE BOARD ON ANNUAL BASIS, THAT IS, ONE YEAR FROM THE DATE OF ISSUE. 3. THE PERMIT HOLDER SHALL HAVE PUBLIC PASSENGER LIABILITY INSURANCE TO THE VALUE DETERMINED BY THE BOARD, WHICH SHALL BE VALID FOR THE DURATION OF THE OPERATING LICENSE AND WHICH SHALL BE AVAILABLE IN THE VEHICLE AT ALL TIMES. 4. THE DESTINGUISHING MARK ISSUED WITH THE OPERATING LICENSE OR ANY TIME THEREAFTER MUST BE DISPLAYED ON THE VEHICLE AT ANY TIME IN THE MANNER PRESCRIBED PRESCRIBED. 5. THE DRIVER OF THE VEHICLE MUST BE IN POSSESSION OF A VALID PROFFESSIONAL DRIVING PERMIT (PRDP). 6. THE OPERATOR IS ALLOWED TO OPERATE A PUBLIC TRANSPORT SERVICE BY MEANS OF A MOTOR VEHICLE WHICH IS DESIGNED, OR LAWFULLY ADAPTED, IN COMPLIANCE WITH THE NATIONAL ROAD TRAFFIC ACT, (ACTNO.93 OF 1996), TO CARRY FEWER THAN 05 SEATED PERSONS, INCLUDING THE DRIVER, WHERE THAT VEHICLE: (A) IS EQUIPPED WITH A SEALED METER CALIBRATED TO THE SPECIFIC VEHICLE IN USE, IN GOOD WORKING ORDER, FOR THE PURPOSE OF DETERMINING THE FARE PAYABLE (B) IS AVAILABLE FOR HIRING BY HAILING OTHERWISE STAND FOR HIRE AT A RANK AS IT IS DEFINED ABOVE. (C) RANK / HOLDING PLACE. D) EQUIPPED. 7. METERED TAXIS MAY LEAVE THEIR DEFINED AREAS OF OPERATION IF. PRESCRIBED. 7. METERED TAXIS MAY LEAVE THEIR DEFINED AREAS OF OPERATION IF: >> THEY CARRY THE SAME PASSENGERS TO AND FROM THEIR DESTINATIONS OR IF >> THE TAXIS RETURNS EMPTY. 8. THE VEHICLE MUST BE MARKED IN THE PRESCRIBED MANNER. 9. THE VEHICLE THAT WAS APPROVED FOR THE OPERATIONS SHALL NOT BE ALTERED WITHOUT THE BOARD'S APPROVAL. 10. A METERED TAXI MAY BE OPERATED AT A FARE NOT DETERMINED BY THE METER IF THE FARE FOR THE PARTICULAR JOURNEY IS AGREED BEFORE THE JOURNEY BEGINS. 11. THE AUTHORITY AND CONDITIONS CONTAINED HEREIN MAY BE REVIEWED AT ANY

TIME. NOTE: THESE CONDITIONS MUST BE DISPLAYED WITHIN THE VEHICLE AT ALL TIMES. OP.8387949. (2) SPEEDY RIDE ID NO 201109563923. (3) DISTRICT: PRETORIA. POSTAL ADDRESS: 3-46TH AVENUE, LAUDIUM, PRETORIA, 0037. (4) NEW APPLICATION. (5) 3 X 15 PASSENGERS. (6) THE CONVEYANCE OF OTHER. (7) AUTHORITY THE CONVEYANCE OF: TOURIST SERVICE AND SHUTTLE SERVICE: TYPE OF SEVICES: TOURIST SERVICE: BOARD ROUTE CODE: 8946395 BOARD KOUTE CODE: 8946395 DESTINATION: TO ALL TOURIST ATTRACTIONS WITHIN THE REPUBLIC OF SOUTH AFRICA. ORIGIN: FROM POINTS WITHIN GAUTENG DESCRIPTION: TOURIST AND THEIR PERSONAL EFFECTS FROM POINTS WITHIN GAUTENG TO TOURIST ATTRACTIONS WITHIN THE REPUBLIC OF SOUTH AFRICA AND RETURN. TIME-RABLES: ON PRE-ARRANGED TRIPS. SERVICE CONDITIONS IMPOSED BY THE BOARD: 1. THIS OPERATING LICENCE IS SUBJECT TO ALL THE RELEVANT PROVISIONS OF THE GAUTENG PUBLIC PASSENGER ROAD TRANSPORT ACT 7 OF 2001, THE GAUTENG PUBLIC PASSENGER ROAD TRANSPORT REGULATIONS OF 2002, THE NATIONAL LAND TRANSPORT TRANSITION ACT 2 OF 2000, NATIONAL TRAFFIC ACT, 1996 AND ALL BY LAWS ELEVANT TO THE LOCAL AUTHORITIES WHERE THE OPERATOR OPERATES. 2. A VALID CERTIFICATE OF FITNESS (COF) MUST BE SUBMITTED TO THE BOARD SUCH A CERTIFICATE SHALL BE RE-EVALUATED ANNUALLY. 3. THE PERMIT HOLDER SHALL HAVE PUBLIC PASSENGER LIABILITY INSURANCE IN SUCH AMOUNTS AS DETERMINED BY THE BOARD, WHICH SHALL BE VALID FOR THE UDERATION OF THE OPERATING LICENSE AND WHICH SHALL BE AVALLABLE IN THE VEHICLE FOR INSPECTION AT ALL TIMES. 4. THE DISTINGUISHING MARK ISSUED WITH THE OPERATING LICENSE MUST BE DISPLAYED IN THE VEHICLE FOR INSPECTED AT ALL TIMES. 5. THE DRIVER OF THE VEHICLE MUST BE IN POSSESSION OF A VALID PROFESSIONAL DRIVING PERMIT (PRDP). 6. NO DALLY SCHEDULED SERVICES OPERATING IN ACORDANCE WITH A TIME-TABLE WILL BE UNDERTAKEN BY THE HOLDER OF THIS OPERATING LICENCE IN TERMS OF THIS AUTHORITY FROM ANY POINT REFERRED TO IN THE SAID AUTHORITY TO ANY OTHER POINT REFEREND. 6. THE TOURIST/S TRAVEL IN A GROUP ANT HE SAME POINT NOT WITHSTANDING THAT THE POINT OF EMBARKING MAY DIFFER FROM DISEMARKING. 7. WHEN TOURIST/S TRAVEL IN A GROUP AND ALL TOURIST COMPANYING THE TOURIST, GUIDE FOR THE RELEVANT GEOGRAPHICAL AREA IN WHICH THE CAMPANYING THE TOURIST, GUIDE FOR THE RELEVANT GEORGAPHICAL AREA IN WHICH THE CAMPANYING THE TOURIST, MATTER, SUCH DRIVER OR SUCH OTHER PERSON ACCOMPANYING THE TOURIST, FURNISHES SUCH TOURIST GEORAPHICAL AREA IN WHICH THE VEHICLE TO ANY MATTER, S DESTINATION: TO ALL TOURIST ATTRACTIONS WITHIN THE REPUBLIC OF SOUTH AFRICA. TIME. TIME. NOTE: THESE CONDITIONS MUST BE DISPLAYED WITHIN THE VEHICLE THE CONVEYANCE OF: SHUTTLE SERVICE: NATIONAL ROUTE CODE: BOARD ROUTE CODE: 8946395 DESTINATION: GREATER JOHANNESBURG METROPOLITAN AREA AND PRETORIA METRO. ORIGIN: O.R.TAMBO INTERNATIONAL AIRPORT OR ANY OTHER AIRPORT IN GAUTENG. DESCRIPTION: SHUTTLE SERVICE MEANS A PUBLIC PASSENGER ROAD TRANSPORT SERVICE PROVIDED IN THE FOLLOWING LIMITED AREA: OR.TAMBO INTERNATIONAL AIRPORT IN THE METRPOLITAN AREA OF EKHURULENI AND JOHANNESBURG METROPOLITAN AREA, MIDRAND AND GREATER TSHWANE (PRETORIA) AREA ON THE FOLLOWING LIMITED APEA. ON THE FOLLOWING LIMITED AREA: (SEE ATTACHED COPIES) TIME-TABLES: THIS IS A UNSCHEDULED ON DEMAND, AS REFERRED TO IN SECTION 17 OF THE GPPRTA: SERVICES CONDITIONS IMPOSED BY THE BOARD: 1. THIS OPERATING LICENSE IS SUBJECT TO ALL THE RELEVANT PROVISIONS OF THE GAUTENG PUBLIC PASSENGER ROAD TRANSPORT ACT 7 OF 2001, THE GAUTENG PUBLIC PASSENGER ROAD TRANSPORT REGULATIONS OF 2002, THE NATIONAL LAND TRANSPORT TRANSITION ACT 22 OF 2000, NATIONAL ROAD TRAFFIC ACT 93 OF 1996, REGULATIONS IN TERMS OF NATIONAL ROAD TRAFFIC ACT, 1996 AND ALL BY-LAWS RELEVANT TO THE LOCAL AUTHORITIES WHERE THE OPERATOR OPERATES. 2. A VALID CERTIFICATE OF FITNESS (COF) MUST BE SUBMITTED TO THE BOARD SUCH A CERTIFICATE SHALL BE RE-EVALUATED ANNUALLY. 3. THE PERMIT HOLDER SHALL HAVE PUBLIC PASSENGER LIABILITY INSURANCE IN SUCH AMOUNTS AS DETERMINED BY THE BOARD, WHICH SHALL BE VALID FOR THE DURATION OF THE OPERATING LICENSE AND WHICH SHALL BE AVAILABLE IN THE OF THE GPPRTA:

VEHICLE FOR INSPECTION AT ALL TIMES. 4. THE DESTINGUISHING MARK ISSUED WITH THE OPERATING LICENSE MUST BE DISPLAYED IN THE VEHICLE FOR INSPECTED AT ALL TIMES. 5. THE DRIVER OF THE VEHICLE MUST BE IN POSSESSION OF A VALID PROFESSIONAL DRIVING PERMIT (PRDP). DRIVING PERMIT (PRDP). 6. A PRE-DETERMINED TARRIF OF (SEE COPY ATTACHED) PER ROUTE WHICH IS ADVERTISED AT TSHWANE AS APPROVED BY TGE BOARD WILL BE CHARGED. 7. THE VEHICLE MUST BE MARKED IN THE PRESCRIBED MANNER. 8. THE VEHICLE THAT WAS APPROVED FOR THE OPERATIONS MAY NOT BE ALTERED WITHOUT BOARD'S APPROVAL. 9. THE AUTHORITY AND CONDITIONS CONTAINED HEREIN MAY BE REVIEWED AT ANY 9. TH TIME. THESE CONDITIONS MUST BE DISPLAYED WITHIN THE VEHICLE. THESE CONDITIONS MUST BE DISPLAYED WITHIN THE VEHICLE RATES PRETORIA WEST PRETORIA WEST TO PRETORIA NORTH PRETORIA WEST TO PRETORIA EAST PRETORIA WEST TO PRETORIA CBD PRETORIA WEST TO MIDRAND PRETORIA WEST TO JOHANNESBURG EAST PRETORIA WEST TO JOHANNESBURG CBD OR TAMBO INTERNATIONAL AIRPORT TO PRETORIA NORTH PRETORIA WEST TO JOHANNESBURG CBD OR TAMBO INTERNATIONAL AIRPORT TO PRETORIA NORTH OR TAMBO INTERNATIONAL AIRPORT TO PRETORIA WEST OR TAMBO INTERNATIONAL AIRPORT TO JOHANNESBURG WEST OR TAMBO INTERNATIONAL AIRPORT TO JOHANNESBURG WEST OR TAMBO INTERNATIONAL AIRPORT TO JOHANNESBURG CBD OR TAMBO INTERNATIONAL AIRPORT TO JOHANNESBURG SOUTH LANSERIA AIRPORT LANSERIA TO PRETORIA NORTH LANSERIA TO PRETORIA WEST LANSERIA AIPORT TO MIDRAND RATES R300.00 R300.00 R250.00 R400.00 R550.00 R550.00 R550.00 R600.00 R550.00 R600.00 R600.00 R600.00 R600.00 R600.00 R620.00 R620.00 R620.00 R620.00 R600.00 R600.00 R600.00 R600.00 LANSERIA AIPORT TO MIDRAND LANSERIA AIPORT TO SANDTON LANSERIA AIPORT TO JOHANNESBURG EAST LANSERIA AIPORT TO JOHANNESBURG CBD LANSERIA AIPORT TO JOHANNESBURG SOUTH R620.00 R620.00 R620.00 R620.00 R620.00 OP.8387950. (2) JUST N CAB ID NO 201003469423. (3) DISTRICT: PRETORIA. POSTAL ADDRESS: 354 LOUIS DRIVE, MONTANA GARDEN, MONTANA GARDEN, 0182. (4) NEW APPLICATION. (5) 3 X 7 PASSENGERS. (6) THE CONVEYANCE OF OTHER. (7) AUTHORITY: (7) AUTHORITY: THE CONVEYANCE: METERED TAXI SERVICE. NATIONAL ROUTE CODE: BOARD ROUTE CODE: 8946396 AREA OF OPERATION: MUNICIPAL BOUNDARY OF THE CITY OF TSHWANE DESTINATION: TO ANY WHERE IN THE REPUBLIC OF SOUTH AFRICA. ORIGIN: THE OPERATOR SHALL BE ENTITLED TO COMMENCE HIS/HER JOURNEY FROM THE HOLDING AREA AT PRETORIA STATION (CNR.PAUL KRUGER AND SCHEIDING STREETS). DESCRIPTION: MAY STAND FOR HIRE AT A RANK AS DEFINED ABOVE AND IS AVAILABLE FOR HIRE BY HAILING, BY TELEPHONE OR BY ANY OTHER COMMUNICATION IN THE TSHWANE APEA TSHWANE AREA. TSHWANE AREA. TIME-TABLE: NOT APPLICABLE SERVICE CONDITIONS IMPOSED BY THE BOARD: 1. THIS OPERATING LICENSE IS SUBJECT TO ALL THE RELEVANT PROVISIONS OF THE GAUTENG PUBLIC PASSENGER ROAD TRANSPORT ACT 7 OF 2001, THE GAUTENG PUBLIC PASSENGER ROAD TRANSPORT REGULATIONS OF 2002, THE NATIONAL LAND TRANSPORT TRANSITION ACT 22 OF 2000, NATIONAL ROAD TRAFFIC ACT 93 OF 1996, REGULATIONS IN TERMS OF NATIONAL ROAD TRAFFIC ACT, 1996 AND ALL THE RELEVANT LOCAL AUTHORITIES' BY-LAWS WITHIN THE APPLICANT'S AREA OF ODEPLATION OPERATION. OPERATION. 2. A VALID CERTIFICATE OF FITNESS (COF) MUST BE SUBMITTED TO THE BOARD ON ANNUAL BASIS, THAT IS, ONE YEAR FROM THE DATE OF ISSUE. 3. THE PERMIT HOLDER SHALL HAVE PUBLIC PASSENGER LIABILITY INSURANCE TO THE VALUE DETERMINED BY THE BOARD, WHICH SHALL BE VALID FOR THE DURATION OF THE OPERATING LICENSE AND WHICH SHALL BE AVAILABLE IN THE VEHICLE AT ALL TIMES. 4. THE DESTINGUISHING MARK ISSUED WITH THE OPERATING LICENSE OR ANY TIME THEREAFTER MUST BE DISPLAYED ON THE VEHICLE AT ANY TIME IN THE MANNER DEFECTORED PRESCRIBED.

5. THE DRIVER OF THE VEHICLE MUST BE IN POSSESSION OF A VALID PROFFESSIONAL DRIVING PERMIT (PRDP).

6. THE OPERATOR IS ALLOWED TO OPERATE A PUBLIC TRANSPORT SERVICE BY MEANS OF A MOTOR VEHICLE WHICH IS DESIGNED, OR LAWFULLY ADAPTED, IN COMPLIANCE WITH THE NATIONAL ROAD TRAFFIC ACT, (ACTNO.93 OF 1996), TO CARRY FEWER THAN 05 SEATED PERSONS, INCLUDING THE DRIVER, WHERE THAT VEHICLE: (A) IS EQUIPPED WITH A SEALED METER CALIBRATED TO THE SPECIFIC VEHICLE IN USE, IN GOOD WORKING ORDER, FOR THE PURPOSE OF DETERMINING THE FARE PAYABLE (B) IS AVAILABLE FOR HIRING BY HAILING OTHERWISE STAND FOR HIRE AT A RANK AS IT IS DEFINED ABOVE. (C) RANK / HOLDING PLACE. (D) EQUIPPED. 7. METERED TAXIS MAY LEAVE THETE DEFINED ADDRE OF OF OFTEN (D) EQUIPPED.
7. METERED TAXIS MAY LEAVE THEIR DEFINED AREAS OF OPERATION IF:
> THEY CARRY THE SAME PASSENGERS TO AND FROM THEIR DESTINATIONS OR IF
> THE TAXIS RETURNS EMPTY.
8. THE VEHICLE MUST BE MARKED IN THE PRESCRIBED MANNER.
9. THE VEHICLE THAT WAS APPROVED FOR THE OPERATIONS SHALL NOT BE ALTERED
WITHOUT THE BOARD'S APPROVAL.
10. A METERED TAXI MAY BE OPERATED AT A FARE NOT DETERMINED BY THE METER
IF THE FARE FOR THE PARTICULAR JOURNEY IS AGREED BEFORE THE JOURNEY BEGINS.
11. THE AUTHORITY AND CONDITIONS CONTAINED HEREIN MAY BE REVIEWED AT ANY TIME. NOTE: THESE CONDITIONS MUST BE DISPLAYED WITHIN THE VEHICLE AT ALL TIMES. OP.8387994. (2) FLIGHT OF THE EAGLE GAME DRIVES ID NO 201010009523. (3) DISTRICT: PRETORIA. POSTAL ADDRESS: PO BOX 56248, WIERDA PARK, PRETORIA, 0149. (4) NEW APPLICATION. (5) 1 X 10 PASSENGERS. (6) THE CONVEYANCE OF OTHER (7) AUTHORITY: THE CONVEYANCE OF: TOURIST SERVICE AND SHUTTLE SERVICE: TYPE OF SEVICES: TOURIST SERVICE: BOARD ROUTE CODE: 8946539 DESTINATION: TO ALL TOURIST ATTRACTIONS WITHIN THE REPUBLIC OF SOUTH DESTINATION: TO AND TOURIST ATTRACTIONS WITHIN THE REPORT OF SOUTH AFRICA. ORIGIN: FROM POINTS WITHIN GAUTENG DESCRIPTION: TOURIST AND THEIR PERSONAL EFFECTS FROM POINTS WITHIN GAUTENG TO TOURIST ATTRACTIONS WITHIN THE REPUBLIC OF SOUTH AFRICA AND RETURN. TIME-RABLES: ON PRE-ARRANGED TRIPS. SERVICE CONDITIONS IMPOSED BY THE BOARD: 1. THIS OPERATING LICENCE IS SUBJECT TO ALL THE RELEVANT PROVISIONS OF THE GAUTENG PUBLIC PASSENGER ROAD TRANSPORT ACT 7 OF 2001, THE GAUTENG PUBLIC PASSENGER ROAD TRANSPORT REGULATIONS OF 2002, THE NATIONAL LAND TRANSPORT TRANSITION ACT 22 OF 2000, NATIONAL TRAFFIC ACT, 1996 AND ALL BY LAWS ELEVANT TO THE LOCAL AUTHORITIES WHERE THE OPERATOR OPERATES. 2. A VALID CERTIFICATE OF FITNESS (COF) MUST BE SUBMITTED TO THE BOARD SUCH A CERTIFICATE SHALL BE RE-EVALUATED ANNUALLY. 3. THE PERMIT HOLDER SHALL HAVE PUBLIC PASSENGER LIABILITY INSURANCE IN SUCH AMOUNTS AS DETERMINED BY THE BOARD, WHICH SHALL BE VALID FOR THE DURATION OF THE OPERATING LICENSE AND WHICH SHALL BE AVAILABLE IN THE VEHICLE FOR INSPECTION AT ALL TIMES. 4. THE DISTINGUISHING MARK ISSUED WITH THE OPERATING LICENSE MUST BE DISPLAYED IN THE VEHICLE FOR INSPECTED AT ALL TIMES. 5. THE DRIVER OF THE VEHICLE FOR INSPECTED AT ALL TIMES. 6. NO DAILY SCHEDULED SERVICES OPERATING IN ACORDANCE WITH A TIME-TABLE WILL BE UNDERDIVER WE WILL UNDER OF PREATING LICENSE WITH A TIME-TABLE AFRICA. DISPLAYED IN THE VEHICLE FOR INSPECTED AT ALL TIMES. 5. THE DRIVER OF THE VEHICLE MUST BE IN POSSESSION OF A VALID PROFESSIONAL DRIVING PERMIT (PRDP). 6. NO DAILY SCHEDULED SERVICES OPERATING IN ACORDANCE WITH A TIME-TABLE WILL BE UNDERTAKEN BY THE HOLDER OF THIS OPERATING LICENCE IN TERMS OF THIS AUTHORITY FROM ANY POINT REFERRED TO IN THE SAID AUTHORITY TO ANY OTHER POINT REFERRED TO HEREIN. 6. THE TOURIST/S TRAVEL IN A GROUP AND ALL TOURIST COMPRISING SUCH A GROUP SHALL EMBARK AND DISEMBARK AS A GROUP AT THE SAME POINT NOT WITHSTANDING THAT THE POINT OF EMBARKING MAY DIFFER FROM DISEMBARKING. 7.WHEN TOURIST/S ARE CONVEYED THE DRIVER OF THE VEHICLE TO WHICH THIS OPERATING LICENCE RELATES OR ANY OTHER PERSON ACCOMPANYING THE TOURIST, FURNISHES SUCH TOURIST WITH INFORMATION OR COMMENTS WITH REGARD TO ANY MATTER, SUCH DRIVER OR SUCH OTHER PERSON MUST BE REGISTERED AS A TOURIST GUIDE FOR THE RELEVANT GEOGRAPHICAL AREA IN WHICH THE CONVEYANCE TAKES PLACE OR BE REGISTERED AS A SPECIALIST TOUR GUIDE (SECTION 21 OF THE TOURISM ACT) TOUR GUIDE APPROPRIATE TO THAT AREA OR RELEVANT MATTER. (IN THE CASE OF A VEHICLE TRANSPORTING LESS THAN NINE PASSENGERS THE DRIVER CAN ALSO ACT AS THE TOUR GUIDE PROVIDED THAT HE/SHE IS QUALIFIED TO DO SO). 8. THE VEHICLE THAT WAS APPROVED FOR THE OPERATIONS MAY NOT BE ALTERED WITHOUT BOARD'S APPROVAL. 9.THE AUTHORITY AND CONDITIONS CONTAINED HEREIN MAY BE REVIEWED AT ANY TIME. NOTE: THESE CONDITIONS MUST BE DISPLAYED WITHIN THE VEHICLE TIME. TIME. NOTE: THESE CONDITIONS MUST BE DISPLAYED WITHIN THE VEHICLE THE CONVEYANCE OF: SHUTTLE SERVICE: NATIONAL ROUTE CODE: BOARD ROUTE CODE: 8946539 DESTINATION: GREATER JOHANNESBURG METROPOLITAN AREA AND PRETORIA METRO. ORIGIN: O.R.TAMBO INTERNATIONAL AIRPORT OR ANY OTHER AIRPORT IN GAUTENG. DESCRIPTION: SHUTTLE SERVICE MEANS A PUBLIC PASSENGER ROAD TRANSPORT

SERVICE PROVIDED IN THE FOLLOWING LIMITED AREA: OR.TAMBO INTERNATIONAL AIRPORT IN THE METRPOLITAN AREA OF EKHURULENI AND JOHANNESBURG METROPOLITAN AREA, MIDRAND AND GREATER TSHWANE (PRETORIA) AREA ON THE FOLLOWING LIMITED AREA: (SEE ATTACHED COPIES) TIME-TABLES: THIS IS A UNSCHEDULED ON DEMAND, AS REFERRED TO IN SECTION 17 TIME-TABLES: THIS IS A UNSCHEDULED ON DEMAND, AS REFERRED TO IN SECTION 17 OF THE GPPRTA: SERVICES CONDITIONS IMPOSED BY THE BOARD: 1. THIS OPERATING LICENSE IS SUBJECT TO ALL THE RELEVANT PROVISIONS OF THE GAUTENG PUBLIC PASSENGER ROAD TRANSPORT ACT 7 OF 2001, THE GAUTENG PUBLIC PASSENGER ROAD TRANSPORT REGULATIONS OF 2002, THE NATIONAL LAND TRANSPORT TRANSITION ACT 22 OF 2000, NATIONAL ROAD TRAFFIC ACT 93 OF 1996, REGULATIONS IN TERMS OF NATIONAL ROAD TRAFFIC ACT, 1996 AND ALL BY-LAWS RELEVANT TO THE LOCAL AUTHORITIES WHERE THE OPERATOR OPERATES. 2. A VALID CERTIFICATE OF FITNESS (COF) MUST BE SUBMITTED TO THE BOARD SUCH A CERTIFICATE SHALL BE RE-EVALUATED ANNUALLY. 3. THE PERMIT HOLDER SHALL HAVE PUBLIC PASSENGER LIABILITY INSURANCE IN SUCH AMOUNTS AS DETERMINED BY THE BOARD, WHICH SHALL BE VALID FOR THE DURATION OF THE OPERATING LICENSE AND WHICH SHALL BE AVAILABLE IN THE VEHICLE FOR INSPECTION AT ALL TIMES. 4. THE DESTINGUISHING MARK ISSUED WITH THE OPERATING LICENSE MUST BE DISPLAYED IN THE VEHICLE MUST BE IN POSSESSION OF A VALID PROFESSIONAL DRIVING PERMIT (PRDP). 6. A PRE-DETERMINED TARRIF OF (SEE COPY ATTACHED) PER ROUTE WHICH IS ADVERTISED AT SHAWANE AS APPROVED BY TGE BOARD WILL BE CHARGED. 7. THE VEHICLE MUST BE MARKED IN THE PRESCRIBED MANNER. 8. THE VEHICLE THAT WAS APPROVED FOR THE OPERATIONS MAY NOT BE ALTERED WITHOUT BOARD'S APPROVAL. 9. THE AUTHORITY AND CONDITIONS CONTAINED HEREIN MAY BE REVIEWED AT ANY TIME. THE GPPRTA: OF TIME. THESE CONDITIONS MUST BE DISPLAYED WITHIN THE VEHICLE. TRANSFERS/SHUTTLE IN GAUTENG QUOTED PER PERSON/ONE WAY ONLY PASSENGERS 1 PASSENGERS 2 TO 4 PASSENGERS5-9 NEW PRICE R375.00 BETWEEN OLIVER TAMBO AIRPORT (ORT) & PRETORIA CENTRAL & PRETORIA NORTH & CENTURION/IRENE R455.00 R285.00 R420.00 R375.00 R375.00 R300.00 R515.00 R285.00 R285.00 R455.00 R455.00 R550.00 & PRETORIA EAST R575.00 R455.00 R550.00 R455.00 & CULLINAN R575.00 R570.00 & BRONKHORSTSPRUIT R750.00 R885.00 OLIVER TAMBO AIRPORT (ORT) MIN.2PASSENGERS OR A RATE OF 1 1/2 PER SINGLE PASSENGERS PASSENGERS& JOHANNESBURG CENTRALR455.00R375.00R285.00& KRUGERSDORP, KLERKSDORP, ROODEPOORT, RANDBURGR570.00R500.00R400.00& SANDTON, MIDRAND, CENTURIONR455.00R375.00R285.00& SOWETO, LENASIAR515.00R420.00R340.00& LESEDI VILLAGE/ CRADLE OF HUMAN KINDR685.00R575.00R570.00STANDING / WAITING TIME WILL BE CALCULATED AT R200/H OR PORTION THEREOFDAILY TRIPS IN GAUTENG- CHARGED PER HOUR 1PASSENGER 2PASSENGERS 3PASSENGERSMINIMUM = R500/HR/PASSENGERR500.00R550.00 EVERY ADDITIONAL PASSENGER WILL BE CHARGED AT R50/HR/PASSENGER R550.00 R600.00 NB: PLEASE ENQUIRE IF YOU SHOULD HAVE A PICK UP POINT OR DESTINATION NOT ON THE LIST, WE WILL GLADLY ASSIST OP.8388005. (2) SEKE CHATTERED SERVICES ID NO 201200039407. (3) DISTRICT: PRETORIA. POSTAL ADDRESS: 21759 MAMELODI EAST, IKAGENG JABULANE STREET, PRETORIA, 0122. (4) NEW APPLICATION. (5) 2 X 4 PASSENGERS. (6) THE CONVEYANCE OF OTHER. (7) AUTHORITY: THE CONVEYANCE OF: SHUTTLE SERVICE: NATIONAL ROUTE CODE: POADD DOUTE CODE: NATIONAL ROUTE CODE: 8946782 BOARD ROUTE CODE: 8946782 DESTINATION: PRETORIA, MIDRAND, SANDTON, OLIVER REGINALD TAMBO INT. INTERNATIONAL AIRPORT, LANSERIA AIRPORT (ON PRE-ARRANGED TRIPS) INTERNATIONAL AIRPORT, LANSERIA AIRPORT (ON PRE-ARRANGED TRIPS) ORIGIN: GREATER TSHWANE (PRETORIA) AREA. DESCRIPTION: SHUTTLE SERVICE MEANS A PUBLIC PASSENGER ROAD TRANSPORT SERVICE PROVIDED IN: THE FOLLOWING LIMITED AREA: JOHANNESBURG METROPOLITAN AREA AND GREATER TSHWANE (PRETORIA) AREA. THIS IS AN UNSCHEDULED SERVICE ON DEMAND, REFERRED TO IN SECTION 17 OF THE GAUTENG PUBLIC PASSENGER ROAD TRANSPORT ACT 7 OF 2001. SERVICE CONDITIONS IMPOSED BY THE BOARD: 1. THIS OPERATING LICENSE IS SUBJECT TO ALL THE PROVISIONS OF THE GAUTENG PUBLIC PASSENGER ROAD TRANSPORT ACT 7 OF 2001, THE GAUTENG PUBLIC TRANSPORT REGULATIONS OF 2002, THE NATIONAL LAND TRANSPORT TRANSITION ACT 22 OF 2000, NATIONAL ROAD TRAFFIC ACT 93 OF 1996 AND ALL BY-LAWS RELEVANT TO THE LOCAL AUTHORITIES WHERE THE OPERATOR OPERATES.

2. A VALID CERTIFICATE OF FITNESS (COF) MUST BE SUBMITTED TO THE BOARD.
SUCH A CERTIFICATE SHAL BE RE-EVALUATED BY ANNUALLY.
3. THE PERMIT HOLDER SHALL HAVE PUBLIC PASSENGER LIABILITY INSURANCE IN SUCH AMOUNTS AS DETERMINED BY THE BOARD, WHICH SHALL BE VALID FOR THE DURATION OF THE PERIOD OF THE OPERATING LICENCE AND WHICH SHALL BE AVAILABLE IN THE VEHICLE FOR INSPECTION AT ALL TIMES.
4. THE DISTINGUISHING MARK ISSUED WITH THE OPERATING LICENSE MUST BE DISPLAYED ON THE VEHICLE AT ALL TIMES IN THE MANNER PRESCRIBED.
5. THE DRIVER OF THE VEHICLE MUST BE IN POSSESSION OF A VALID PROFESSIONAL DRIVING PERMIT (PRDP).
6.A PRE-DETERMINED TARIFF OF (SEE LIST BELOW) PER ROUTE WHICH IS 6.A PRE-DETERMINED TARIFF OF (SEE LIST BELOW) PER ROUTE WHICH IS ADVERTISED AT (TSHWANE-TOLAB) AS APPROVED BY THE BOARD WILL BE CHARGED. 7. THE VEHICLE MUST VE MARKED IN THE PRESCRIBED MANNER. 8. THE AUTHORITY AND CONDITIONS CONTAINED HEREIN MAY BE REVIEWED AT ANYTIME TARIFFS RATES FROM PRETORIA TO OR FROM ORT INTERNATIONAL AIRPORT RATES ARE CHARGED PER VEHICLE PER TRANSFARE, EXTRA R50 PER PICK UP POINT IF PASSENGERS ARE FROM/TO DIFFERENT PICK-UP OR DROP-OFF POINTS (APPLIES FROM 2ND PASSENGER) NUMBER OF PASSENGER 1-3 PAX(COROLLA) 4-7 PAX(KOMBI) ZONE 3 R800.00 ZONE 2 ZONE 1 ZONE 4 R650.00 R900.00 R450.00 R1200.00 R1200.00 R750.00 R1500.00 ZONE 1 PRETORIA CBD AND AREARS WITHIN 5KM ZONE 2 PRETORIA WEST UP TO ATTERIDGEVILLE, PTA NORTH, MONTANA AMD MAMELODI ZONE THE ORCHARDS, ANNLIN, WONDERBOOM NORTH, ROSSLYN ZONE 4 MABOPANE, HAMMANSKRAAL, CULLINAN, BRITS, BRONKHORSTSPRUIT. OTHER 1-3 PAX PRETORIA TO JHB (WITHIN N1, M1, N3 AND N12) R450.00 4-7 PAX PRETORIA TO JHB (WITHIN N1, M1, N3 AND N12) R850.00 1-3 PAX MOVEMENT WITHIN PRETORIA OR JHB CBD SURROUNDING AREA IS FROM R150.00 TO R300.00 4-7 PAX MOVEMENT WITHIN PRETORIA OR JHB CBD SURROUNDING AREA IS FROM R250.00 TO R600.00 OP.8388009. (2) EZ SHUTTLE ID NO 200619430923. (3) DISTRICT: PRETORIA. POSTAL ADDRESS: P O BOX 72525, LYNWOOD RIDGE, PRETORIA, 0040. (4) ADDITIONAL VEHICLE. (5) 1 X 13 PASSENGERS. (6) THE CONVEYANCE OF OTHER. ADDITIONAL VEHICLE. (5) I X IS PASSENGERS. (6) THE CONVEIANCE OF OTHER. (7) AUTHORITY: THE CONVEYANCE OF: CHARTER TYPE SERVICE: NATIONAL ROUTE CODE: BOARD ROUTE CODE: 8946781 DESTINATION: TO POINTS WITH A COMMON DESTINATION WITHIN THE BOUNDARIES OF THE REPUBLIC OF SOUTH AFRICA AND BACK TO POINTS WITHIN THE PROVINCE OF DESITING TO FORMED WITH A FOUND DACK TO POINTS WITHIN THE PROVINCE OF GAUTENG ORIGIN: FROM POINTS SITUATED WITHIN THE PROVINCE OF GAUTENG DESCRIPTION: TRIPS MUST BE BETWEEN POINTS SITUATED WITHIN THE PROVINCE OF GAUTENG TO POINTS WITH A COMMON DESTINATION WITHIN THE BOUNDARIES OF THE REPUBLIC OF SOUTH AFRICA AND THE SAME GROUP BACK TO THE STARTING POINTS WITHIN THE PROVINCE OF GAUTENG TIME-TABLES: PRE-ARRANGED TRIPS SERVICE CONDITIONS IMPOSED BY THE BOARD: 1. THIS OPERATING LICENCE IS SUBJECT TO ALL THE RELEVANT PROVISIONS OF THE GAUTENG PUBLIC PASSENGER ROAD TRANSPORT ACT 7 OF 2001, THE GAUTENG PUBLIC PASSENGER ROAD TRANSPORT REGULATIONS OF 2002, THE NATIONAL LAND TRANSPORT TRANSITION ACT 22 OF 2000, NATIONAL ROAD TRAFFIC ACT 93 OF 1996, REGULATIONS IN TERMS OF NATIONAL ROAD TRAFFIC ACT, 1996 AND ALL BY-LAWS RELEVANT TO THE LOCAL AUTHORITIES WHERE THE OPERATOR OPERATES. 2. A VALID CERTIFICATE OF FITNESS (COF) MUST BE SUBMITTED TO THE BOARD ON AN ANNUAL BASIS ONE YEAR FROM THE DATE OF ISSUE. 3. THE VEHICLE THAT WAS APPROVED FOR THE OPERATIONS MAY NOT BE ALTERED WITHOUT BOARD'S APPROVAL 4. THE PERMIT HOLDER SHALL HAVE PUBLIC PASSENGER LIABILITY INSURANCE IN SUCH AMOUNTS AS DETERMINED BY THE BOARD, WHICH SHALL BE VALID FOR THE DURATION OF THE PERIOD OF THE OPERATING LICENCE AND WHICH SHALL BE AVAILABLE IN THE VEHICLE AT ALL TIMES IN THE MANNER PRESCRIBED. 5. THE DISTINGUISING MARK ISSUED WITH THE OPERATING LICENSE MUST BE DISPLAYED ON THE VEHICLE AT ALL TIMES IN THE MANNER PRESCRIBED. 6. THE DRIVER OF THE VEHICLE MUST BE IN POSSESSION OF A VALID PROFESSIONAL DRIVING PERMIT (PROP). 7. THIS SERVICE IS FOR THE CONVEYANCE OF GROUPS OF PASSENGERS ON PRE-ARRANGED TRIPS INCLUDING SPECIAL EVENTS WITH A CHAUFFER DRIVEN VEHICLE. 8. A SPECIAL EVENT MEANS A CULTURAL, MARRIAGE, FUNERALS, RELIGIOUS, SPORTING (SUPPORTERS OR PARTICIPANTS), RECREATIONAL EVENT, OR ANY ENTERTAINMENT, CONFERENCE, EXHIBITION OR SHOW, WHICH IS TO OCCURE OR TO BE GAUTENG

HELD ON A SPECIFIC DAY OR A NUMBER OF SPECIFIC CONSECUTIVE DAYS AT A PREDETERMINED VENUE OR VENUES; 9. IN THE CASE OF A LONG DISTANCE SERVICE THE HOLDER MUST KEEP IN THE VEHICLE AND COMPLETE A PASSENGER LIST AS PRESCRIBED. (NAME OF PASSENGER, CONTACT PERSON, CONTACT NUMBER AND ADDRESS) 10.THE AUTHORITY AND CONDITIONS CONTAINED HEREIN MAY BE REVIEWED AT ANY TIME NOTE: THESE CONDITIONS MUST BE DISPLAYED WITHIN THE VEHICLE. OP.8388110. (2) TO TRANS COACHES CC TT ID NO 199905434923. (3) DISTRICT: PRETORIA. POSTAL ADDRESS: P O BOX 75, MODDERFONTEIN, 1645. NEW APPLICATION. (5) 1 X 65 PASSENGERS. (6) THE CONVEYANCE OF OTHER. AUTHORITY: THE CONVEYANCE OF: CHARTER TYPE SERVICE: NATIONAL ROUTE CODE: BOARD ROUTE CODE: 8946780 DESTINATION: TO POINTS WITH A COMMON DESTINATION WITHIN THE BOUNDARIES OF THE REPUBLIC OF SOUTH AFRICA AND BACK TO POINTS WITHIN THE PROVINCE OF DESTINATION: TO POINTS WITH A COMMON DESTINATION WITHIN THE BOUNDARIES OF THE REPUBLIC OF SOUTH AFRICA AND BACK TO POINTS WITHIN THE PROVINCE OF GAUTENG ORIGIN: FROM POINTS SITUATED WITHIN THE PROVINCE OF GAUTENG DESCRIPTION: TRIPS MUST BE BETWEEN POINTS SITUATED WITHIN THE PROVINCE OF GAUTENG TO POINTS WITH A COMMON DESTINATION WITHIN THE BOUNDARIES OF THE REPUBLIC OF SOUTH AFRICA AND THE SAME GROUP BACK TO THE STARTING POINTS WITHIN THE PROVINCE OF GAUTENG TIME-TABLES: PRE-ARRANGED TRIPS SERVICE CONDITIONS IMPOSED BY THE BOARD: 1. THIS OPERATING LICENCE IS SUBJECT TO ALL THE RELEVANT PROVISIONS OF THE GAUTENG PUBLIC PASSENGER ROAD TRANSPORT ACT 7 OF 2001, THE GAUTENG PUBLIC PASSENGER ROAD TRANSPORT REGULATIONS OF 2002, THE NATIONAL LAND TRANSPORT TRANSTITION ACT 22 OF 2000, NATIONAL ROAD TRAFFIC ACT 33 OF 1996, REGULATIONS IN TERMS OF NATIONAL ROAD TRAFFIC ACT, 1996 AND ALL BY-LAWS RELEVANT TO THE LOCAL AUTHORITIES WHERE THE OPERATOR OPERATES. 2. A VALID CERTIFICATE OF FITNESS (COF) MUST BE SUBMITTED TO THE BOARD ON AN ANNUAL BASIS ONE YEAR FROM THE DATE OF ISSUE. 3. THE VEHICLE THAT WAS APPROVED FOR THE OPERATIONS MAY NOT BE ALTERED WITHOUT BOARD'S APPROVAL 4. THE PERMIT HOLDER SHALL HAVE PUBLIC PASSENGER LIABILITY INSURANCE IN SUCH AMOUNTS AS DETERMINED BY THE BOARD, WHICH SHALL BE VALID FOR THE DURATION OF THE PERIOD OF THE OPERATING LICENCE AND WHICH SHALL BE AVAILABLE IN THE VEHICLE FOR INSPECTION AT ALL TIMES. 5. THE DISTINGUISING MARK ISSUED WITH THE OPERATING LICENSE MUST BE DISPLAYED ON THE VEHICLE MUST BE IN POSSESSION OF A VALUE PROFESSIONAL DRIVING PERMIT (PRDP). 7. THIS SERVICE IS FOR THE CONVEYANCE OF GROUPS OF PASSENGERS ON PRE-ARANGED THES INCLUDING SPECIAL EVENTS WITH A CHAUFFER DRIVEN VEHICLE. 8. A SECIAL EVENT MEANS A CULTURAL, MARRIAGE, FUNERALS, RELIGIOUS, SPORTING (SUPPORTERS OR PARTICE PASSENGER LIST AS PRESCRIBED. (NAMY ENTERTAINMENT, CONFERENCE, EXHIBITION OR SHOW, WHICH IS TO OCCURE OR TO BELLD ON A SPECIFIC DAY OR A NUMBER OF SPECIFIC CONSECTIVE DAYS GAUTENG TIME. NOTE: THESE CONDITIONS MUST BE DISPLAYED WITHIN THE VEHICLE. OP.8388189. (2) MFULWANE MH ID NO 7908315512084. (3) DISTRICT: PRETORIA. POSTAL ADDRESS: 645 ZONE 23, GA-RANKUWA, GA-RANKUWA, 0208. NEW APPLICATION. (5) 1 X 14 PASSENGERS. (6) THE CONVEYANCE OF OTHER. (7) AUTHORITY: THE CONVEYANCE OF: EDUCATION AND CHARTER SERVICE: NATIONAL ROUTE CODE: BOARD ROUTE CODE: 8946847 DESTINATION:TO CHRISTIAN PROGRESSIVE COLLAGE AND HILLVIEW HIGH SCHOOL AT PRETORIA UNDER TSHWANE METRO. PRETORIA UNDER TSHWANE METRO. ORIGIN: FROM GA-RANKUWA. DESCRIPTION: EDUCATION SERVICES IS SPECIFICALLY FOR THE CONVEYANCE OF LEARNERS, STUDENTS, PRE-SCHOOL CHILDREN, AND SUPERVISORS BETWEEN PLACES OF RESIDENCE (THEIR) AND EDUCATION, INSTITUTIONS. TIME-TABLES: THE SCHEDULES FOR THIS SERVICE IS AS FOLLOWS: DEPARTURE TIMES: 04H50 AM AND 06H35 AM. RETURN TIMES: 13H30 PM AND 16H00 PM. DETAILED ROUTE DESCRIPTION: FROM 645 ZONE 23, AT 04H50 START JOURNEY AS FOLLOWS, TURN RIGHT AT THE T-JUNCTION, PROCEED STRAIGHT PASS PHILLY TAVERN, AT TRAFFIC CYCLE PROCEED STRAIGHT TO PICK UP SHIMMY DICHABE HOUSE NO.3561 UNIT 17 AT 05H00, THEN

PROCEED STRAIGHT, TURN LEFT TO PICK UP DUDUETSANG MOLEMELA AT HOUSE NO.9539 UNIT 17 AT 05H05, SAME STREET THIRD HOUSE B TO PICK UP DINEO MAKGATHULELA AT HOUSE NO.9536 UNIT 17 UNIT 17 AT 05H07 SECOND HOUSE, THEN COLLECT GONTSE MOROPA AT HOUSE NO 9537 UNIT 17 AT 05H10, PROCEED STRAIGHT USING SAME STREET TO PICK UP KARABELO MONTSHO AT HOUSE NO.9534 UNIT 17 AT 05H15 THE MAKE U-TURN USING THE SAME ROUTE, THEN DRIVE ON MAKINTA HIGHWAY, TURN RIGHT FASS TOTAL GARAGE PROCEED STRAIGHT INTO ARENA STREET TO PICK UP ATLEGANG MASEES AT HOUSE NO.2215 UNIT 08 AND THEMBA MSISKA AT HOUSE NO.1889 UNIT 08 AT 05H20, PROCEED STRAIGHT PASS LAPIS TAVERN THEN TURN LEFT INTO RAMOTLHAPI STREET TO PICK UP KHOLO KALULU AT HOUSE NO.979 UNIT 7 AT 05H25 THE PROCEED STRAIGHT, TURN RIGHT INTO ARMOROKA STREET TO PICK UP TUMI ZUBANE AT HOUSE NO.1080 UNIT 7 AT 05H30, THEN MAKE U-TURN USING SAME STREET TO MAKINTA ROUTE, THEN DRIVE TO UNIT 4 USING MAKINTA HIGH WAY PASS ROBOT TURN LEFT AT TOTAL GARAGE INTO GOITSIM ANG STREET TO PICK UP BOIPELO MATHEBA AT HOUSE NO.5631 UNIT 4 AT 05H40, PROCEED STRAIGHT THEN TURN RIGHT INTO MAUMANE STREET TO PICK UP KAGISO MPHAHLELE AT HOUSE NO.5713 UNIT 4 AT 05H42 ON THE SAME STREET THEN PICK UP BONDLO SEKAMELA AT HOUSE NO.5720 UNIT 4 AT 05H44, PROCEED THEN TURN LEFT PAST LOUIS TAVERN INTO SAKIES STREET TO PICK UP KEARABETSWE MOENG AT HOUSE NO.4692 UNIT 05H46 PROCEED STRAIGHT AT T-JUNCTION THEN TURN LEFT INTO KGWARE ROAD TO PICK UP GONTSE MOROPA AT HOUSE NO.943 UNIT 4 A 105H55, MAKE U-TURN USING SAME STREET THEN TO HILLVIEW HIGH SCHOOL AND CHRISTIAN PROGRESSIVE COLLEGE USING VAN DER HOF ROAD. SAME ROAD AND CHRISTIAN PROGRESSIVE COLLEGE USING VAN DER HOF ROAD. SAME ROAD AND CHRISTIAN PROGRESSIVE COLLEGE USING VAN DER HOF ROAD. SAME ROAD TRANSPORT ACT 7 OF 2001, THE GAUTENG PUBLIC PASSENGER ROAD TRANSPORT REGULATION AT 16H00. SERVICES CONDITIONS IMPOSED BY BOARD: 1. THEN OF RATING LICENCE IS SUBJECT TO ALL THE RELEVANT PROVISIONS OF THE GAUTENG OF NATINGAL ROAD TRAFFIC ACT 93 OF 1996, REGULATIONS IN TERMS OF NATINGAL RO DURATION OF THE PERIOD OF THE OPERATING LICENCE AND WHICH SHALL BE AVAILABLE IN THE VEHICLE FOR INSPECTION AT ALL TIMES. 4. THE DISTINGUISHING MARK ISSUED WITH THE OPERATING LICENCE MUST BE DISPLAYED ON THE VEHICLE AT ALL TIMES IN THE MANNER PRESCRIBED. 5. THE DRIVER OF THE VEHICLE MUST BE IN POSSESSION OF A VALID PROFESSIONAL DRIVING PERMIT (PRDP). 6. THE OPERATOR IS ALSO ALLOWED TO TRANSPORT INDIVIDUALS OR GROUPS OF PASSENGERS (LEARNERS AND EDUCATORS) ON UNSCHEDULED TRIPS TO AND FROM THEIR EDUCATIONAL INSTITUTION, THAT ARE CONCERNED EXCLUSIVELY WITH EDUCATION-RELATED ACTIVITIES. 7. AT ALL TIMES THE HOLDER OF THIS OPERATING LICENCE MUST KEEP IN THE VEHICLE AND COMPLETE A PASSENGER LIST AS PRESCRIBED. (NAME OF PASSENGER, VEHICLE AND COMPLETE A PASSENGER LIST AS PRESCRIBED. (NAME OF PASSENGER, CONTACT PERSON, CONTACT NUMBER AND ADDRESS). 8. THE VEHICLE THAT WAS APPROVED FOR THE OPERATIONS MAY NOT BE ALTERED WITHOUT BOARDÆS APPROVAL 9. THE AUTHORITY AND CONDITIONS CONTAINED HEREIN MAY BE REVIEWED AT ANY TIME. NOTE: THESE CONDITIONS MUST BE DISPLAYED WITHIN THE VEHICLE THE CONVEYANCE OF CHARTER TYPE SERVICE: NATIONAL ROUTE CODE: BOARD ROUTE CODE: 8946847 DESTINATION: TO POINTS WITH A COMMON DESTINATION WITHIN THE BOUNDARIES OF THE REPUBLIC OF SOUTH AFRICA AND BACK TO POINTS WITHIN THE PROVINCE OF GAUTENG ORIGIN: FROM POINTS SITUATED WITHIN THE PROVINCE OF GAUTENG DESCRIPTION: TRIPS MUST BE BETWEEN POINTS SITUATED WITHIN THE PROVINCE OF GAUTENG TO POINTS WITH A COMMON DESTINATION WITHIN THE BOUNDARIES OF THE REPUBLIC OF SOUTH AFRICA AND THE SAME GROUP BACK TO THE STARTING POINTS WITHIN THE PROVINCE OF GAUTENG. TIME TABLES: PRE-ARRANGED TRIPS 1. THIS OPERATING LICENCE IS SUBJECT TO ALL THE RELEVANT PROVISIONS OF THE GAUTENG PUBLIC PASSENGER ROAD TRANSPORT ACT 7 OF 2001, THE GAUTENG PUBLIC PASSENGER ROAD TRANSPORT REGULATIONS OF 2002, THE NATIONAL LAND TRANSPORT TRANSITION ACT 22 OF 2000,NATIONAL ROAD TRAFFIC ACT 93 OF 1996, REGULATIONS IN TERMS OF NATIONAL ROAD TRAFFIC ACT, 1996 AND ALL BY-LAWS RELEVANT TO THE LOCAL AUTHORITIES WHERE THE OPERATOR OPERATES. 2. A VALID CERTIFICATE OF FITNESS (COF) MUST BE SUBMITTED TO THE BOARD SUCH A CERTIFICATE SHALL BE RE-EVALUATED ANNUALLY. 3. THE VEHICLE THAT WAS APPROVED FOR THE OPERATIONS MAY NOT BE ALTERED WITHOUT BOARDÆS APPROVAL. 4. THE PERMIT HOLDER SHALL HAVE PUBLIC PASSENGER LIABILITY INSURANCE IN FROM POINTS SITUATED WITHIN THE PROVINCE OF GAUTENG ORIGIN: 4. THE PERMIT HOLDER SHALL HAVE PUBLIC PASSENGER LIABILITY INSURANCE IN SUCH AMOUNTS AS DETERMINED BY THE BOARD, WHICH SHALL BE VALID FOR THE AVAILABLE IN THE VEHICLE FOR INSPECTION AT ALL TIMES. 5. THE DISTINGUISHING MARK ISSUED WITH THE OPERATING LICENCE MUST BE

DISPLAYED ON THE VEHICLE AT ALL TIMES IN THE MANNER PRESCRIBED. 6. THE DRIVER OF THE VEHICLE MUST BE IN POSSESSION OF A VALID PROFESSIONAL DRIVING PERMIT (PRDP). 7. THIS SERVICE IS FOR THE CONVEYANCE OF GROUPS OF PASSENGERS ON PRE-ARRANGED TRIPS INCLUDING SPECIAL EVENTS WITH A CHAUFFER DRIVEN VEHICLE. 8. A ææSPECIAL EVENTÆÆ MEANS A CULTURAL, MARRIAGE, FUNERALS, RELIGIOUS, SPORTING (SUPPORTERS OR PARTICIPANTS), RECREATIONAL EVENT, OR ANY ENTERTAINMENT, CONFERENCE, EXHIBITION OR SHOW, WHICH IS TO OCCUR OR BE HELD ON A SPECIFIC DAY OR A NUMBER OF SPECIFIC CONSECUTIVE DAYS AT A PREDETERMINED VENUE OR VENUES; 9. THE VEHICLE MUST BE MARKED IN THE PRESCRIBED MANNER PREDETERMINED VENUE OR VENUES; 9. THE VEHICLE MUST BE MARKED IN THE PRESCRIBED MANNER. 10. IN THE CASE OF A LONG DISTANCE SERVICE THE HOLDER MUST KEEP IN THE VEHICLE AND COMPLETE A PASSENGER LIST AS PRESCRIBED. (NAME OF PASSENGER, CONTACT PERSON, CONTACT NUMBER AND ADDRESS) THE AUTHORITY AND CONDITIONS CONTAINED HEREIN MAY BE REVIEWED AT ANY TIME. NOTE: THESE CONDITIONS MUST BE DISPLAYED WITHIN THE VEHICLE OP.8388190. (2) MABENA BI ID NO 7902025255084. (3) DISTRICT: PRETORIA. POSTAL ADDRESS: 1838 PHASE 8, G-RANKUWA, G-RANKUWA, 0208. (4) NEW APPLICATION. (5) 1 X 10 PASSENGERS. (6) THE CONVEYANCE OF OTHER. (7)

THE AUTHORITY AND CONDITIONS CONTAINED HEREIN MAY BE REVIEWED AT ANY TIME. NOTE: THESE CONDITIONS MUST BE DISPLAYED WITHIN THE VEHICLE THE CONVEYANCE OF CHARTER TYPE SERVICE: NATIONAL ROUTE CODE: BOARD ROUTE CODE: 8946849 DESTINATION: TO POINTS WITH A COMMON DESTINATION WITHIN THE BOUNDARIES OF THE REPUBLIC OF SOUTH AFRICA AND BACK TO POINTS WITHIN THE PROVINCE OF DESTINATION: TO POINTS WITH A COMMON DESTINATION WITHIN THE BOUNDARIES OF THE REPUBLIC OF SOUTH AFRICA AND BACK TO POINTS WITHIN THE PROVINCE OF GAUTENG ORIGIN: FROM POINTS SITUATED WITHIN THE PROVINCE OF GAUTENG DESCRIPTION: TRIPS MUST BE BETWEEN POINTS SITUATED WITHIN THE PROVINCE OF GAUTENG TO POINTS WITH A COMMON DESTINATION WITHIN THE BOUNDARIES OF THE REPUBLIC OF SOUTH AFRICA AND THE SAME GROUP BACK TO THE STARTING POINTS WITHIN THE PROVINCE OF GAUTENG. TIME TABLES: PRE-ARRANGED TRIPS 1. THIS OPERATING LICENCE IS SUBJECT TO ALL THE RELEVANT PROVISIONS OF THE GAUTENG PUBLIC PASSENGER ROAD TRANSPORT ACT 7 OF 2001, THE GAUTENG PUBLIC PASSENCER ROAD TRANSPORT REGULATIONS OF 2002, THE NATIONAL LAND TRANSPORT TRANSITION ACT 22 OF 2000, NATIONAL ROAD TRAFFIC ACT 93 OF 1996, REGULATIONS IN TERMS OF NATIONAL ROAD TRAFFIC ACT, 1996 AND ALL BY-LAWS RELEVANT TO THE LOCAL AUTHORITIES WHERE THE OPERATOR OPERATES. 2. A VALID CERTIFICATE OF FITNESS (COF) MUST BE SUBMITTED TO THE BOARD SUCH A CERTIFICATE SHALL BE RE-EVALUATED ANNUALLY. 3. THE VEHICLE THAT WAS APPROVED FOR THE OPERATIONS MAY NOT BE ALTERED WITHOUT BOARDES APPROVAL. 4. THE PERMIT HOLDER SHALL HAVE PUBLIC PASSENGER LIABILITY INSURANCE IN SUCH AMOUNTS AS DETERMINED BY THE BOARD, WHICH SHALL BE VALID FOR THE AVAILABLE IN THE VEHICLE AT ALL TIMES IN THE MANNER PRESCRIBED. 6. THE DISTINGUISHING MARK ISSUED WITH THE OPERATIONS OF AVALID PROFESSIONAL DRIVING PERMIT (PRDP). 7. THIS SERVICE IS FOR THE CONVEYANCE OF GROUPS OF PASSENGERS ON PRE-ARANGED THES INCLUDING SPECIAL EVENTS WITH A CHAUFFER DRIVEN VEHICLE. 8. A ##SPECIAL EVENT&E MEANS A CULTURAL, MARRIAGE, FUNERALS, RELIGIOUS, SPORTING (SUPPORTERS OR PARTICIPANTS), RECREATIONALS, TO ANY ENTERTAINMENT, CONFERENCE, EXHIBITION OR SHOW, WHICH IS TO OCCUR OR BE HELD ON A \$FECIFIC THEY ALDORDARES? 7. THE VEHICLE MUST BE MARKE GAUTENG OP.8388270. (2) MAKABONGWE SHUTTLE SERVICES (PTY) LTD ID NO 201207774607. (3) DISTRICT: PRETORIA. POSTAL ADDRESS: NO 3 SAMBOK PEUL, ERF 479 SAVANNAH COUNTRY ESTAT, PRETORIA, 0001. (4) NEW APPLICATION. (5) 2 X 5 PASSENGERS. (6) THE CONVEYANCE OF OTHER. (7) AUTHORITY: THE CONVEYANCE OF: SHUTTLE SERVICE: NATIONAL ROUTE CODE: THE CONVEYANCE OF: SHUTTLE SERVICE: NATIONAL ROUTE CODE: SOARD ROUTE CODE: 8946775 DESTINATION: PRETORIA, MIDRAND, SANDTON, OLIVER REGINALD TAMBO INT. AIRPORT ORIGIN: GREATER TSHWANE (PRETORIA) AREA. DESCRIPTION: SHUTTLE SERVICE MEANS A PUBLIC PASSENGER ROAD TRANSPORT SERVICE PROVIDED IN: THE FOLLOWING LIMITED AREA: JOHANNESBURG METROPOLITAN AREA AND GREATER TSHWANE (PRETORIA) AREA. THIS IS AN UNSCHEDULED SERVICE ON DEMAND, REFERRED TO IN SECTION 17 OF THE GAUTENG PUBLIC PASSENGER ROAD TRANSPORT ACT 7 OF 2001. SERVICE CONDITIONS IMPOSED BY THE BOARD: 1. THIS OPERATING LICENSE IS SUBJECT TO ALL THE PROVISIONS OF THE GAUTENG PUBLIC PASSENGER ROAD TRANSPORT ACT 7 OF 2001, THE GAUTENG PUBLIC TRANSPORT REGULATIONS OF 2002, THE NATIONAL LAND TRANSPORT TRANSITION ACT 22 OF 2000, NATIONAL ROAD TRAFFIC ACT 93 OF 1996 AND ALL BY-LAWS RELEVANT TO THE LOCAL AUTHORITIES WHERE THE OPERATOR OPERATES. 2. A VALID CERTIFICATE OF FITNESS (COF) MUST BE SUBMITTED TO THE BOARD. SUCH A CERTIFICATE SHAL BE RE-EVALUATED BY ANNUALLY. 3. THE PERMIT HOLDER SHALL HAVE PUBLIC PASSENGER LIABILITY INSURANCE IN SUCH AMOUNTS AS DETERMINED BY THE BOARD, WHICH SHALL BE VALID FOR THE DURATION OF THE PERIOD OF THE OPERATING LICENCE AND WHICH SHALL BE AVAILABLE IN THE VEHICLE FOR INSPECTION AT ALL TIMES. 4. THE DISTINGUISHING MARK ISSUED WITH THE OPERATING LICENSE MUST BE DISPLAYED ON THE VEHICLE MAST BI IN POSSESSION OF A VALID PROFESSIONAL DRIVING PERMIT (PROP). 6.A PRE-DETERMINED TARLE MAYE BLE IN POSSESSION OF A VALID PROFESSIONAL DRIVING PERMIT (PROP). 6.A PRE-DETERMINET TALEMENT FOR LOWNED BY THE BOARD WILL BE CHARGED.

7. THE VEHICLE MUST VE MARKED IN THE PRESCRIBED MANNER. 8. THE AUTHORITY AND CONDITIONS CONTAINED HEREIN MAY BE REVIEWED AT ANYTIME TARIFFS/FARES PER ROUTE: DEPARTURE PRETORIA TO OR TAMBO INT. AIRPORT R450.00 SANDTON TO OR TAMBO INT. AIRPORT R380.00 1) AOGPGP0111216 2) P.J MOTAUNG 5604255738084 6

4) LGPGP0140773 Replacement of Vehicle 6)

7.1.) Proposed List of Routes7.1.1.) Minibus taxi-type service

(

3) 454 FRENCH STR, IRON, DE-DEUR, 1960 MEYERTON AFRICAN TAXI ASSOCIATION
5) 1 x 12 (Seating)

Gazette Number: INCR/DECR 039 (21 Jun 2012)

- 7.1.1.1. MEYERTON (MAIN TAXI RANK) (Origin), HENLEY ON KLIP(ZOZAYI TEMPORARY ALLOCATED TAXI RANK) (Destination) - GPSDMMATA0901(1001J41001J400050917)FROM MERYERTON MAIN TAXI RANK LOAD TURN RIGHT INTO MEYER STREET TURN RIGHT MITCHELL STREET TURN LEFT INTO VERWOED WEG AND JOIN R551 TURN LEFT INTO D1576 EWELME ROAD DROP OFF AND LOAD AT ZOZAYI (SHOPPING COMPLEX) TEMPORARY ALLOCATED TAXI RANK PROCEED TURN LEFT INTO CLEVE ROAD DROP OFF AND LOAD AT GOLF PARK DROP OFF AND LOAD PROCEED TO HENLY ON KLIP ZOZAYI TEMPORARY ALLOCATED TAXI RANK DROP OFF AND LOAD AND RETURN BACK THE SAME ROUTE TO MEYERTON MAIN TAXI RANK.
- 7.1.1.2. PALM SPRINGS TEMPORARY ALLOCATED TAXI RANK (Origin), MEYERTON (MAIN TAXI RANK) (Destination) -GPSDMMATA0902(1000211001J400050918)FROM PALM SPRINGS TEMPORARY ALLOCATED TAXI RANK LOAD, TURN RIGHT HAMILTON ROAD TURN LEFT INTO MOLEKO STREET TURN LEFT STERLING ROAD TURN RIGHT WELGEVONDEN ROAD TURN LEFT INTO THE TAXI RANK EXTENSION 10 LOAD AND TURN LEFT WELGEVONDEN ROAD ALONG THE ROUTE DROP OFF AND LOAD TURN LEFT INTO DE DEUR ROAD ROSE ROAD TURN RIGHT INTO JOHANNESURG VEREENIGING ROAD TURN LEFT INTO MEYERTON ROAD JOHAN LE ROUX ROAD TURN RIGHT GALLOWAY STREET (BUS TERMINUS) DROP OFF AND LOAD RETURN BACK TO GALLOWAY STREET TURN LEFT TO DIENSLAAN ROAD TURN RIGHT FENTON STREET TURN LEFT BOET KRUGER ROAD NOORD TUN LEFT MEYER STREET TURN LEFT INTO MEYERTON MAIN TAXI RANK DROP OFF AND LOAD RETURN BACK THE SAME ROUTE TO PALMSPRINGS TEMPORARY ALLOCATED TAXI RANK.
- 7.1.1.3. BOITUMELO TEMPORARY ALLOCATED TAX RANK (Origin), MEYERTON (MAIN TAXI RANK) (Destination) -GPSDMMATA0903(1001J41001J400050920)FROM BOITUMELO TEMPORARY ALLOCATED TAXI RANK LOAD TURN LEFT INTO NELSON MANDELA ROAD TURN LEFT INTO R553 GOLDEN HIGHWAY TURN RIGHT INTO MOSHOESHOE STREET DROP OFF AND LOAD TURN LEFT INTO FRANK CHIKANE STREET TURN RIGHT INTO SELBOURNE ROAD DROP OFF AND LOAD TURN LEFT INTO EASTERN BY-PASS TURN RIGHT INTO UNION ROAD ALONG THE ROUTE DROP OFF AND LOAD JOIN ROSE ROAD AND TURN RIGHT INTO JOHANNESBURG VEREENIGING ROAD TURN LEFT INTO WEILBACH ROAD DROP OFF AND LOAD JOHAN LE ROUX ROAD TURN RIGHT GALLOWAY STREET (BUS TERMINUS) DROP OFF AND LOAD RETURN BACK TO GALLOWAY STREET TURN LEFT TO DIENSLAAN ROAD TURN RIGHT FENTON STREET TURN LEFT BOET KRUGER ROAD TURN LEFT MEYER STREET TURN LEFT INTO MEYERTON MAIN TAXI RANK DROP OFF AND LOAD RETURN BACK THE SAME ROUTE TO BOITUMELO TEMPORARY ALLOCATED TAXI RANK.
- 7.1.1.4. EVATON MAIN TAXI RANK(BUS TERMINUS) (Origin), MEYERTON (MAIN TAXI RANK) (Destination) -GPSDMMATA0905A(10017T1001J400050926)FROM EVATON MAIN TAXI RANK (BUS TERMINUS) LOAD TURN RIGHT AND TURN INTO MOSHOESHOE ROAD TURN RIGHT INTO EASTERN ROAD ALONG THE ROUTE DROP OFF AND LOAD JOIN UNION ROAD DROP OFF AND LOAD AND TURN LEFT INTO UNION ROAD DROP OFF AND LOAD AT RESIDENSIA TEMPORARY ALLOCATED TAXI RANK DROP OFF AND LOAD JOIN ROSE ROAD ALONG THE ROUTE DROP OFF AND LOAD TURN RIGHT JOHANNESBURG-VEREENIGING ROAD DROP OFF AND LOAD TURN LEFT WEILBACH ROAD JOHAN LE ROUX ROAD DROP OFF AND LOAD TURN RIGHT INTO GALLOWAY STREET (BUS TERMINUS) DROP OFF AND LOAD BACK TO GALLOWAY STREET TURN LEFT TO DIENSLAAN ROAD TURN RIGHT FENTON STREET TURN LEFT BOET KRUGER ROAD NOORD TURN LEFT MEYER STREET TURN LEFT INTO MEYERTON MAIN TAXI RANK DROP OFF AND LOAD RETURN BACK THE SAME ROUTE TO EVATON MAIN (BUS TERMINUS) TAXI RANK.
- 7.1.1.5. SEBOKENG (MOTLALEPULA TAXI RANK) (Origin), MEYERTON (MAIN TAXI RANK) (Destination) -GPSDMMATA0906(1001HV1001J400050927)FROM SEBOKENG MOTLALEPULA TAXI RANK LOAD TURN RIGHT INTO MOSHOESHOE STREET PROCEED AT MASOHENG POST OFFICE DROP OFF AND LOAD TURN LEFT PASS COMMUNITY HALL DROP OFF AND LOAD PROCEED TO GOBI'S TWALA TURN RIGHT AND PROCEED TURN RIGHT AND PROCEED PASS BOTEBOTSEBO HIGH SCHOOL TURN LEFT AND TURN RIGHT AND LEFT PROCEED STRIAGHT THROUGH ZONE 13 TURN RIGHT AT THE CLINIC AND JOIN LEROTHODI STREET TURN LEFT INTO HLABULA STREET TURN RIGHT INTO MANGOPE STREET TURN LEFT INTO MOSHOESHOE ROAD AND TURN RIGHT INTO WISSELS MOTA STREET JOIN VILAKAZI STREET PASS THROUGH ZONE 8 AND JOIN SELBOURNE STREET PROCEED AND JOIN JOHAN VAN DER MERWE STREET TURN LEFT INTO SEBE STREET TURN RIGHT INTO UNION ROAD AND JOIN ROSE ROAD ALONG THE ROUTE DROP OFF AND LOAD TURN RIGHT JOHANNESBURG-VEREENIGING ROAD DROP OFF AND LOAD TURN LEFT WEILBACH ROAD JOHAN LE ROUX ROAD DROP OFF AND LOAD TURN RIGHT INTO GALLOWAY STREET (BUS TERMINUS) DROP OFF AND LOAD BACK TO GALLOWAY STREET TURN LEFT TO DIENSLAAN ROAD TURN RIGHT FENTON STREET TURN LEFT BOET KRUGER ROAD NOORD TURN LEFT MEYER STREET TURN LEFT INTO MEYERTON MAIN TAXI RANK DROP OFF AND LOAD RETURN BACK THE SAME ROUTE TO SEBOKENG MOTLALEPULA TAXI RANK.

- 7.1.1.6. SEBOKENG (MOTLALEPULA TAXI RANK) (Origin), MEYERTON (MAIN TAXI RANK) (Destination) -GPSDMMATA0907(1001HX1001J400050929)FROM SEBOKENG MOTLALEPULA TAXI RANK LOAD TURN RIGHT INTO MOSHOESHOE STREET PROCEED AT MASOHENG POST OFFICE DROP OFF AND LOAD TURN RIGHT INTO HOUTKOP WEG AND TURN LEFT INTO LEBOHANG MAHATA STREET DROP OFF AND LOAD. DROP OFF AND LOAD AT KWAGGASTROOM STATION PROCEED AND DROP OFF AND LOAD AT EATONSIDE STATION ALONG EASTERN BY-PASS DROP OFF AND LOAD JOIN SEBE STREET DROP OFF AND LOAD TURN RIGHT UNION ROAD JOIN ROSE ROAD ALONG THE ROUTE DROP OFF AND LOAD TURN RIGHT JOHANNESBURG-VEREENIGING ROAD DROP OFF AND LOAD TURN LEFT WEILBACH ROAD JOHAN LE ROUX ROAD DROP OFF AND LOAD TURN RIGHT INTO GALLOWAY STREET (BUS TERMINUS) DROP OFF AND LOAD BACK TO GALLOWAY STREET TURN LEFT TO DIENSLAAN ROAD TURN RIGHT FENTON STREET TURN LEFT BOET KRUGER ROAD NOORD TURN LEFT MEYER STREET TURN LEFT INTO MEYERTON MAIN TAXI RANK DROP OFF AND LOAD RETURN BACK THE SAME ROUTE TO SEBOKENG MOTLALEPULA TAXI RANK.
- 7.1.1.7. RESIDENSIA TEMPORARY ALLOCATED TAXI RANK (Origin), WALKERVILLE TEMPORARY ALLOCATED TAXI RANK (Destination) - GPSDMMATA0908(1001HT1001J400050932)FROM RESIDENSIA TEMPORARY ALLOCATED TAXI RANK LOAD TURN LEFT INTO UNION ROAD JOIN ROSE ROAD ALONG THE ROUTE DROP OFF AND LOAD TURN RIGHT JOHANNESBURG-VEREENIGING ROAD TURN LEFT INTO FOURTH STREET INTO WALKERVILLE TEMPORARY ALLOCATED TAXI RANK DROP OFF AND LOAD RETURN BACK THE SAME ROUTE TO RESIDENSIA TEMPORARY ALLOCATED TAXI RANK.
- 7.1.1.8. EVATON NORTH TEMPORARY ALLOCATED TAXI RANK (Origin), WALKERVILLE TEMPORARY ALLOCATED TAXI RANK (Destination) GPSDMMATA0908A(10002A1001J400050933)FROM EVATON NORTH TEMPORARY ALLOCATED TAXI RANK LOAD TURN RIGHT INTO WELGEVONDEN ROAD ALONG THE ROUTE DROP OFF AND LOAD, LOAD AT LAKESIDE ESTATE PROCEED TURN LEFT AND JOIN ROSE ROAD ALONG THE ROUTE DROP OFF AND LOAD TURN LEFTRIGHT INTO JOHANNESBURG-VEREENIGING ROAD TURN RIGHT FOURTH STREET INTO WALKERVILLE TEMPORARY ALLOCATED TAX! RANK DROP OFF AND LOAD RETURN BACK THE SAME ROUTE TO EVATON NORTH TEMPORARY ALLOCATED TAXI RANK.
- 7.1.1.9. RESIDENSIA TEMPORARY ALLOCATED TAXI RANK (Origin), Tsakane (Brakpan) (Destination) -GPSDMMATA0904(1001HT1205PO10050922)RESIDENSIA TEMPORARY ALLOCATED TAXI RANK LOAD TURN RIGHT INTO EASTERN BY-PASS ROAD TURN RIGHT INTO UNION ROAD JOIN ROSE ROAD AND TURN RIGHT INTO JOHANNESBURG-VEREENIGING ROAD TURN LEFT INTO WEILBACH ROAD JOHAN LE ROUX ROAD AND TURN LEFT TO MEYER STREET TURN RIGHT TO BOET KRUGER AND TURN RIGHT TO MEYERTON MAIN TAXI RANK LOAD TURN LEFT TO BOET KRUGER TURN LEFT TO MEYER STREET TURN RIGHT TO M61 SPRINGBOK ROAD TURN RIGHT TO R550 HEIDELBERG ROAD TURN LEFT TO R23 BENONI HEIDELBERG ROAD TURN RIGHT TO GELUKSDAL ROAD TURN RIGHT TO TWELF ROAD TURN LEFT TO NDABA STREET TURN LEFT TO PHOLOSONG HOSPITAL TAXI AND TURN LEFT TO NDABA STREET AND TURN LEFT TO BLACK HEATH ROAD TURN LEFT TO TSAKANE MAJOLA TAXI RANK DROP OFF AND LOAD RETURN BACK THE SAME ROUTE RESIDENSIA TEMPORARY ALLOCATED TAXI RANK.
- 7.1.1.1 EVATON MAIN TAXI RANK(BUS TERMINUS) (Origin), MEYERTON (MAIN TAXI RANK) (Destination) -GPSDMMATA0905(10017T1001J400050924) FROM ÉVATON MAIN TAXI RANK (BUS TERMINUS) LOAD TURN LEFT INTO ADAMS ROAD TURN LEFT INTO UNIÓN ROAD JOIN ROSE ROAD ALONG THE ROUTE DROP OFF AND LOAD TURN RIGHT JOHANNESBURG-VEREENIGING ROAD DROP OFF AND LOAD TURN LEFT WEILBACH ROAD JOHAN LE ROUX ROAD DROP OFF AND LOAD TURN RIGHT INTO GALLOWAY STREET (BUS TERMINUS) DROP OFF AND LOAD BACK TO GALLOWAY STREET TURN LEFT TO DIENSLAAN ROAD TURN RIGHT FENTON STREET TURN LEFT BOET KRUGER ROAD NOORD TURN LEFT MEYER STREET TURN LEFT INTO MEYERTON MAIN TAXI RANK DROP OFF AND LOAD RETURN BACK THE SAME ROUTE TO EVATON MAIN (BUS TERMINUS) TAXI RANK.

1) AOGPGP0111529 2) A GROENING 6010115247085 1

4) LGPGP0120420 Replacement of Vehicle

6)

3) 46 ISIPHETHWE SECTION, TEMBISA, KEMPTON PARK, 1632 LETHABONG TAXI ASSOCIATION 5) 1 x 11 (Seating) Gazette Number: INCR/DECR 039 (21 Jun 2012)

7.1.) Proposed List of Routes

7.1.1.) Minibus taxi-type service

7.1.1.1. EDENVALE EASTLEIGH COMMUTERS TAXI RANK (Origin), JOHANNESBURG KRUIS STREET TEMPORARY ALLOCATED TAXI RANK (Destination) - GPEMMLETA1501(10009Y1001KS10051674)FROM EDENVALE EASTLEIGH COMMUTERS TAXI RANK LOAD, TURN RIGHT INTO HENDRICK POTGIETER STREET PROCEED INTO VAN RIEBEECK AVENUE, TURN RIGHT INTO R25 PROCEED STRAIGHT, PROCEED AND JOIN KITCHENER AVENUE AND DROP OFF, PROCEED AND PASS JEPPE POLICE STATION DROP OFF, PROCEED STRAIGHT INTO

COMMISSIONER STREET DROP OFF, TURN RIGHT INTO TROYE STREET DROP OFF, PROCEED AND TURN LEFT INTO PRITCHARD STREET PROCEED AND TURN LEFT INTO KRUIS STREET TEMPORARY ALLOCATED TAXI RANK DROP OFF AND LOAD.

IN RETURN: FROM KRUIS STREET TEMPORARY ALLOCATED TAXI RANK, TURN LEFT INTO MARKET STREET PROCEED AND PASS JEPPE POLICE STATION PROCEED AND JOIN KITCHNER AVENU PROCEED AND JOIN R25, PROCEED STRAIGHT AND TURN LEFT INTO VAN RIEBEECK AVENUE PROCEED AND TURN RIGHT INTO HOMESTEAD ROAD PROCEED AND TURN LEFT INTO MAIN ROAD PROCEED STRAIGHT INTO EASTGHLEIGH TAXI RANK.

- 7.1.1.2. EDENVALE EASTLEIGH COMMUTERS TAXI RANK (Origin), TEMBISA ESIVANABAQCA BUS STOP TEMPORARY ALLOCATED TAXI RANK (Destination) - GPEMMLETA1502(10009Y1205LZ00051675)FROM EDENVALE EASTLEIGH COMMUTERS TAXI RANK LOAD, PROCEED AND JOIN EDENDALE ROAD PROCEED AND TURN LEFT INTO PALLISER STREET, PROCEED TURN RIGHT INTO TERRACE ROAD, PROCEED AND TURN LEFT INTO BETSHANA ROAD PROCEED AND JOIN LAURIE ROAD DROP AND LOAD, TURN RIGHT INTO R25, PROCEED AND TURN LEFT INTO ZUURFONTEIN ROAD, PROCEED STRAIGHT AND JOIN ANDREW MAPHETHU ROAD AND DROP OFF, TURN RIGHT AND PASS TEMBISA THITENG TAXI RANK DROP OFF, TURN RIGHT INTO BENJAMEN NTLHANE DRIVE DROP OFF, TURN LEFT INTO SEPHANIA MATHEBULA DRIVE DROP OFF, PROCEED STRIAGHT INTO ESIVANABAQCA BUS STOP TEMPORARY ALLOCATED TAXI RANK, DROP OFF AND LOAD RETURN BACK THE SAME ROUTE TO EDENVALE EASTLEIGH COMMUTERS TAXI RANK.
- 7.1.1.3. EDENVALE EDENMALL TAXI RANK (Origin), TEMBISA ESIVANABAQCA BUS STOP TEMPORARY ALLOCATED TAXI RANK (Destination) - GPEMMLETA1503(10009Y1205LZ00051677)FROM EDENVALE EDENMALL TAXI RANK LOAD, PROCEED AND JOIN VOORTREKKER AVENUE PROCEED AND TURN RIGHT INTO HEDRICK POTGIETER STREET, PROCEED AND JOIN ENDENDALE ROAD, PROCEED AND TURN LEFT INTO PALLISER ROAD, PROCEED AND TURN RIGHT INTO TERRECE ROAD PROCEED TURN LEFT INTO BETSHCHANA PROCEED AND JOIN LAURIE ROAD DROP AND LOAD, TURN RIGHT INTO R25, PROCEED AND TURN LEFT INTO ZUURFONTEIN ROAD, PROCEED STRAIGHT AND JOIN ANDREW MAPHETHU ROAD AND DROP OFF, TURN RIGHT AND PASS TEMBISA THITENG TAXI RANK DROP OFF, TURN RIGHT INTO BENJAMEN NTLHANE DRIVE DROP OFF, TURN LEFT INTO SEPHANIA MATHEBULA DRIVE DROP OFF, PROCEED STRIAGHT INTO ESIVANABAQCA BUS STOP TEMPORARY ALLOCATED TAXI RANK, DROP OFF AND LOAD RETURN BACK THE SAME ROUTE TO EDENDALE MALL TAXI RANK.
- 7.1.1.4. EDENVALE BETSCHANA TAXI RANK (Origin), TEMBISA ESIVANABAQCA BUS STOP TEMPORARY ALLOCATED TAXI RANK (Destination) - GPEMMLETA1504(10009Y1205LZ00051678)FROM EDENVALE BETSCHANA TAXI RANK LOAD, PROCEED AND JOIN BETSCHANA ROAD, PROCEED AND JOIN LAURIE ROAD, DROP AND LOAD, TURN RIGHT INTO R25, PROCEED AND TURN LEFT INTO ZUURFONTEIN ROAD, PROCEED STRAIGHT AND JOIN ANDREW MAPHETHU ROAD AND DROP OFF, TURN RIGHT AND PASS TEMBISA THITENG TAXI RANK DROP OFF, TURN RIGHT INTO BENJAMEN NTLHANE DRIVE DROP OFF, TURN LEFT INTO SEPHANIA MATHEBULA DRIVE DROP OFF, PROCEED STRIAGHT INTO ESIVANABAQCA BUS STOP TEMPORARY ALLOCATED TAXI RANK, DROP OFF AND LOAD RETURN BACK THE SAME ROUTE TO EDENVALE BETSCHANA TAXI RANK.
- 7.1.1.5. EDENVALE JABULA TAXI RANK (Origin), TEMBISA ESIVANABAQCA BUS STOP TEMPORARY ALLOCATED TAXI RANK (Destination) - GPEMMLETA1505(10009Y1205LZ00051680)FROM EDENVALE JABULA TAXI RANK LOAD, PROCEED AND JOIN VAN RIEBEECK AVENUE PROCEED AND TURN RIGHT INTO TERRECE ROAD PROCEED AND TURN LEFT INTO BETSCHANA ROAD PROCEED AND JOIN LAURIE ROAD, DROP AND LOAD, TURN RIGHT INTO R25, PROCEED AND TURN LEFT INTO ZUURFONTEIN ROAD, PROCEED STRAIGHT AND JOIN ANDREW MAPHETHU ROAD AND DROP OFF, TURN RIGHT AND PASS TEMBISA THITENG TAXI RANK DROP OFF, TURN RIGHT INTO BENJAMEN NTLHANE DRIVE DROP OFF, TURN LEFT INTO SEPHANIA MATHEBULA DRIVE DROP OFF, PROCEED STRIAGHT INTO ESIVANABAQCA BUS STOP TEMPORARY ALLOCATED TAXI RANK, DROP OFF AND LOAD RETURN BACK THE SAME ROUTE TO EDENVALE JABULA TAXI RANK.
- 7.1.1.6. EDENVALE EASTLEIGH COMMUTERS TAXI RANK (Origin), TEMBISA SWAZI INN TAXI RANK (Destination) -GPEMMLETA1506(10009Y1205LZ00051683)FROM EDENVALE EASTLEIGH COMMUTERS TAXI RANK LOAD, PROCEED AND JOIN EDENDALE ROAD PROCEED AND TURN LEFT INTO PALLISER STREET, PROCEED TURN RIGHT INTO TERRACE ROAD, PROCEED AND TURN LEFT INTO BETSHANA ROAD PROCEED AND JOIN LAURIE ROAD DROP AND LOAD, TURN RIGHT INTO R25, PROCEED AND TURN LEFT INTO ZUURFONTEIN ROAD, PROCEED STRAIGHT AND JOIN ANDREW MAPHETHU ROAD AND DROP OFF, TURN LEFT INTO JOHN NKADIMENG DROP OFF, TURN RIGHT INTO MAMASHIANOKE DRIVE DROP OFF, TURN LEFT INTO JOHN NYANGA DRIVE DROP OFF, PROCEED STRAIGHT INTO TEMBISA SWAZI INN TAXI RANK DROP OFF AND LOAD, RETURN BACK THE SAME ROUTE TO EDENVALE EASTLEIGH COMMUTERS TAXI RANK.
- 7.1.1.7. EDENVALE EDENMALL TAXI RANK (Origin), TEMBISA SWAZI INN TAXI RANK (Destination) -GPEMMLETA1507(10009Y1205LZ00051686)FROM EDENVAL EDENMALL TAXI RANK LOAD, PROCEED AND JOIN VOORTREKKER AVENUE PROCEED AND TURN RIGHT INTO HEDRICK POTGIETER STREET, PROCEED AND

JOIN ENDENDALE ROAD, PROCEED AND TURN LEFT INTO PALLISER ROAD, PROCEED AND TURN RIGHT INTO TERRECE ROAD PROCEED TURN LEFT INTO BETSHCHANA PROCEED AND JOIN LAURIE ROAD DROP AND LOAD, TURN RIGHT INTO R25, PROCEED AND TURN LEFT INTO ZUURFONTEIN ROAD, PROCEED STRAIGHT AND JOIN ANDREW MAPHETHU ROAD AND DROP OFF, TURN LEFT INTO JOHN NKADIMENG DROP OFF, TURN RIGHT INTO MAMASHIANOKE DRIVE DROP OFF, TURN LEFT INTO JOHN NYANGA DRIVE DROP OFF, PROCEED STRAIGHT INTO TEMBISA SWAZI INN TAXI RANK DROP OFF AND LOAD, RETURN BACK THE SAME ROUTE TO EDENVALE EDENMALL TAXI RANK.

- 7.1.1.8. EDENVALE BETSCHANA TAXI RANK (Origin), TEMBISA SWAZI INN TAXI RANK (Destination) -GPEMMLETA1508(10009Y1205LZ00051689)FROM EDENVALE BETSHCHANA TAXI RANK LOAD, PROCEED AND JOIN BETSCHANA ROAD, PROCEED AND JOIN LAURIE ROAD, DROP AND LOAD, TURN RIGHT INTO R25, PROCEED AND TURN LEFT INTO ZUURFONTEIN ROAD, PROCEED STRAIGHT AND JOIN ANDREW MAPHETHU ROAD AND DROP OFF, TURN LEFT INTO JOHN NKADIMENG DROP OFF, TURN RIGHT INTO MAMASHIANOKE DRIVE DROP OFF, TURN LEFT INTO JOHN NYANGA DRIVE DROP OFF, PROCEED STRAIGHT INTO TEMBISA SWAZI INN TAXI RANK DROP OFF AND LOAD, RETURN BACK THE SAME ROUTE TO EDENVALE BETSCHANA TAXI RANK.
- 7.1.1.9. EDENVALE JABULA TAXI RANK (Origin), TEMBISA SWAZI INN TAXI RANK (Destination) -GPEMMLETA1509(10009Y1205LZ00051694)FROM EDENVALE JABULA TAXI RANK LOAD, PROCEED AND JOIN VAN RIEBEECK AVENUE PROCEED AND TURN RIGHT INTO TERRECE ROAD PROCEED AND TURN LEFT INTO BETSCHANA ROAD PROCEED AND JOIN LAURIE ROAD, DROP AND LOAD, TURN RIGHT INTO R25, PROCEED AND TURN LEFT INTO ZUURFONTEIN ROAD, PROCEED STRAIGHT AND JOIN ANDREW MAPHETHU ROAD AND DROP OFF, TURN LEFT INTO JOHN NKADIMENG DROP OFF, TURN RIGHT INTO MAMASHIANOKE DRIVE DROP OFF, TURN LEFT INTO JOHN NYANGA DRIVE DROP OFF, PROCEED STRAIGHT INTO TEMBISA SWAZI INN TAXI RANK DROP OFF AND LOAD, RETURN BACK THE SAME ROUTE TO EDENVALE JABULA TAXI RANK.
- 7.1.1.1 EDENVALE EDENMALL TAXI RANK (Origin), TEMBISA THITENG TAXI RANK (Destination) -GPEMMLETA1510(10009Y1205LZ00051697)FROM EDENVALE EASTLEIGH COMMUTERS TAXI RANK LOAD, PROCEED AND JOIN EDENDALE ROAD PROCEED AND TURN LEFT INTO PALLISER STREET, PROCEED TURN RIGHT INTO TERRACE ROAD, PROCEED AND TURN LEFT INTO BETSHANA ROAD PROCEED AND JOIN LAURIE ROAD DROP AND LOAD, TURN RIGHT INTO R25, PROCEED AND TURN LEFT INTO ZUURFONTEIN ROAD, PROCEED STRAIGHT AND JOIN ANDREW MAPHETHU ROAD AND DROP OFF, TURN RIGHT INTO TEMBISA THITENG TAXI RANK, DROP OFF AND LOAD RETURN BACK THE SAME ROUTE TO EDENVALE EASTLEIGH COMMUTERS TAXI RANK.
- 7.1.1.1 EDENVALE EDENMALL TAXI RANK (Origin), TEMBISA THITENG TAXI RANK (Destination) -GPEMMLETA1511(10009Y1205LZ00051699)FROM EDENMALL TAXI RANK LOAD, PROCEED AND JOIN VOORTREKKER AVENUE PROCEED AND TURN RIGHT INTO HEDRICK POTGIETER STREET, PROCEED AND JOIN ENDENDALE ROAD, PROCEED AND TURN LEFT INTO PALLISER ROAD, PROCEED AND TURN RIGHT INTO TERRECE ROAD PROCEED TURN LEFT INTO BETSHCHANA PROCEED AND JOIN LAURIE ROAD DROP AND LOAD TURN RIGHT INTO R25, PROCEED AND TURN LEFT INTO ZUURFONTEIN ROAD, PROCEED STRAIGHT AND JOIN ANDREW MAPHETHU ROAD AND DROP OFF, TURN RIGHT INTO TEMBISA THITENG TAXI RANK, DROP OFF AND LOAD RETURN BACK THE SAME ROUTE TO EDENVALE EDENMALL TAXI RANK.
- 7.1.1.1 EDENVALE BETSCHANA TAXI RANK (Origin), TEMBISA THITENG TAXI RANK (Destination) -GPEMMLETA1512(10009Y1205LZ00051701)FROM EDENVALE BETSCHANA TAXI RANK LOAD, PROCEED AND JOIN BETSCHANA ROAD, PROCEED AND JOIN LAURIE ROAD, DROP AND LOAD, TURN RIGHT INTO R25, PROCEED AND TURN LEFT INTO ZUURFONTEIN ROAD, PROCEED STRAIGHT AND JOIN ANDREW MAPHETHU ROAD AND DROP OFF, TURN RIGHT INTO TEMBISA THITENG TAXI RANK, DROP OFF AND LOAD RETURN BACK THE SAME ROUTE TO EDENVALE BETSCHANA TAXI RANK.
- 7.1.1.1 EDENVALE JABULA TAXI RANK (Origin), TEMBISA THITENG TAXI RANK (Destination) -GPEMMLETA1513(10009Y1205LZ00051703)FROM EDENVALE JABULA TAXI RANK LOAD, PROCEED AND JOIN VAN RIEBEECK AVENUE PROCEED AND TURN RIGHT INTO TERRECE ROAD PROCEED AND TURN LEFT INTO BETSCHANA ROAD PROCEED AND JOIN LAURIE ROAD, DROP AND LOAD, TURN RIGHT INTO R25, PROCEED AND TURN LEFT INTO ZUURFONTEIN ROAD, PROCEED STRAIGHT AND JOIN ANDREW MAPHETHU ROAD AND DROP OFF, TURN RIGHT INTO TEMBISA THITENG TAXI RANK, DROP OFF AND LOAD RETURN BACK THE SAME ROUTE TO EDENVALE JABULA TAXI RANK.
- 7.1.1.1 (LETHABONG) EDENVALE EASTLEIGH COMMUTERS TAXI RANK (Origin), GERMISTON MAIN TAXI RANK (Destination) - GPEMMLETA1514(10009Y1000HU00051705)FROM (LETHABONG) EDENVALE EASTLEIGH COMMUTERS TAXI RANK LOAD, TURN LEFT INTO MAIN ROAD, PROCEED AND JOIN HORWOOD ROAD TURN LEFT INTO VAN RIEBEECK AVENUE, PROCEED AND JOIN SHAMROCK ROAD DROP OFF AND LOAD, PROCEED AND TURN RIGHT INTO JOHAN ROAD DROP OFF, PROCEED AND JOIN VICTORIA ROAD DROP OFF, TURN LEFT

INTO KNOX STREET DROP OFF, TURN RIGHT INTO RAILWAY STREET ALONG THE ROUTE DROP OFF AND LOAD, AND TURN RIGHT INTO GERMISTON TAXI RANK DROP OFF AND LOAD, RETURN BACK THE SAME ROUTE TO (LETHABONG) EASTLEIGH COMMUTERS TAXI RANK.

- 7.1.1.1 EDENVALE EDENMALL TAXI RANK (Origin), GERMISTON MAIN TAXI RANK (Destination) -GPEMMLETA1515(10009Y1000HU00051707)FROM EDENMALL TAXI RANK LOAD, PROCEED STRAIGHT INTO, VAN RIEBEECK AVENUE, PROCEED AND JOIN SHAMROCK ROAD, DROP OFF LOAD PROCEED AND TURN RIGHT INTO JOHAN ROAD DROP OFF LOAD, PROCEED AND JOIN VICTORIA ROAD DROP OFF, TURN LEFT INTO KNOX STREET DROP OFF, TURN RIGHT INTO RAILWAY STREET DROP OFF AND LOAD, AND TURN RIGHT INTO GERMISTON TAXI RANK DROP OFF AND LOAD, RETURN BACK THE SAME ROUTE TO EDENMALL TAXI RANK.
- 7.1.1.1 EDENVALE EASTLEIGH COMMUTERS TAXI RANK (Origin), PHOMOLONG TAXI RANK (Destination) -GPEMMLETA1520(10009Y1000J600051709)FROM EDENVALE EASTLEIGH COMMUTERS TAXI RANK LOAD, PROCEED AND JOIN EDENDALE ROAD PROCEED AND TURN LEFT INTO PALLISER STREET, PROCEED TURN RIGHT INTO TERRACE ROAD, PROCEED AND TURN LEFT INTO BETSHANA ROAD PROCEED AND JOIN LAURIE ROAD DROP OFF AND LOAD, TURN RIGHT INTO R25, PROCEED AND TURN LEFT INTO ZUURFONTEIN ROAD, PROCEED STRAIGHT, TURN LEFT INTO ALLENDALE ROAD DROP OFF, TURN RIGHT INTO MADUNA STREET DROP OFF PROCEED AND TURN RIGHT INTO PHOMOLONG TAXI RANK DROP OFF AND LOAD.

IN RETURN: FROM PHOLOMOLONG TAXI RANK TURN RIGHT INTO SONGO ROAD, TURN RIGHT INTO ZUURFONTEIN ROAD, TURN LEFT INTO R25 PROCEED AND TURN LEFT INTO LEONDALE ROAD DROP OFF PROCEED AND JOIN BESTCHANA ROAD DROP OFF, TURN RIGHT INTO TERRACE ROAD DROP OFF, TURN LEFT INTO PALLISER ROAD DROP OFF, TURN RIGHT INTO EDENDALE ROAD DROP OFF PROCEED AND JOIN HENDRICK POTGIETER STREET DROP OFF, TURN LEFT INTO VOORTREKKER AVENUE ALONG THE ROUTE DROP OFF AND TURN RIGHT INTO EDENVALE EASTLEIGH COMMUTERS TAXI RANK.

- 7.1.1.1 EDENVALE EDENMALL TAXI RANK (Origin), PHOMOLONG TAXI RANK (Destination) -GPEMMLETA1521(10009Y1000J600051710)FROM EDENVALE EDENMALL TAXI RANK LOAD, PROCEED AND JOIN EDENDALE ROAD PROCEED AND TURN LEFT INTO PALLISER STREET, PROCEED TURN RIGHT INTO TERRACE ROAD, PROCEED AND TURN LEFT INTO BETSHANA ROAD PROCEED AND JOIN LAURIE ROAD DROP AND LOAD, TURN RIGHT INTO R25, PROCEED AND TURN LEFT INTO ZUURFONTEIN ROAD, PROCEED STRAIGHT, TURN LEFT INTO ALLENDALE ROAD DROP OFF, TURN RIGHT INTO MADUNA STREET DROP OFF PROCEED AND TURN RIGHT INTO PHOMOLONG TAXI RANK TURN RIGHT INTO SONGO ROAD, TURN RIGHT INTO ZUURFONTEIN ROAD, TURN LEFT INTO R25 PROCEED AND TURN LEFT INTO LEONDALE ROAD DROP OFF PROCEED AND JOIN BESTCHANA ROAD DROP OFF, TURN RIGHT INTO TERRACE ROAD DROP OFF, TURN LEFT INTO PALLISER ROAD DROP OFF, TURN RIGHT INTO TERRACE ROAD DROP OFF, TURN LEFT INTO PALLISER ROAD DROP OFF, TURN RIGHT INTO EDENDALE ROAD DROP OFF, TURN HENDRICK POTGIETER STREET DROP OFF, TURN RIGHT INTO VOORTREKKER AVENUE ALONG THE ROUTE DROP OFF AND TURN RIGHT INTO EDENVALE EDENDALE MALL TAXI RANK.
- 7.1.1.1 EDENVALE BETSCHANA TAXI RANK (Origin), PHOMOLONG TAXI RANK (Destination) -GPEMMLETA1522(10009Y1000J600051711)FROM BETSCHANA TAXI RANK LOAD, PROCEED AND JOIN VOORTREKKER AVENUE PROCEED AND TURN RIGHT INTO HEDRICK POTGIETER STREET, PROCEED AND JOIN ENDENDALE ROAD, PROCEED AND TURN LEFT INTO PALLISER ROAD, PROCEED AND TURN RIGHT INTO TERRECE ROAD PROCEED TURN LEFT INTO BETSCHANA PROCEED AND JOIN LAURIE ROAD DROP AND LOAD, TURN RIGHT INTO R25, PROCEED AND TURN LEFT INTO ZUURFONTEIN ROAD, PROCEED STRAIGHT, TURN LEFT INTO ALLENDALE ROAD DROP OFF, TURN RIGHT INTO MADUNA STREET DROP OFF PROCEED AND TURN RIGHT INTO PHOMOLONG TAXI RANK DROP OFF AND LOAD.
 IN RETURN: FROM PHOLOMOLONG TAXI RANK TURN RIGHT INTO SONGO ROAD, TURN RIGHT INTO ZUURFONTEIN ROAD, TURN LEFT INTO R25 PROCEED AND TURN LEFT INTO LEONDALE ROAD DROP OFF PROCEED AND JOIN BESTCHANA ROAD DROP OFF, TURN RIGHT INTO SONGO ROAD, TURN RIGHT INTO ZUURFONTEIN ROAD, TURN LEFT INTO R25 PROCEED AND TURN LEFT INTO LEONDALE ROAD DROP OFF PROCEED AND JOIN BESTCHANA ROAD DROP OFF, TURN RIGHT INTO TERRACE ROAD DROP OFF, TURN LEFT INTO PALLISER ROAD DROP OFF, TURN RIGHT INTO EDENDALE ROAD DROP OFF PROCEED AND JOIN HENDRICK POTGIETER STREET DROP OFF, TURN RIGHT INTO VOORTREKKER AVENUE ALONG THE ROUTE DROP OFF AND TURN RIGHT INTO EDENVALE BETSCHANA TAXI RANK.
- 7.1.1.1 EDENVALE JABULA TAXI RANK (Origin), PHOMOLONG TAXI RANK (Destination) -GPEMMLETA1523(10009Y1000J600051712)FROM EDENVALE JABULA TAXI RANK LOAD, PROCEED AND JOIN VAN RIEBEECK AVENUE PROCEED AND TURN RIGHT INTO TERRECE ROAD PROCEED AND TURN LEFT INTO BETSCHANA ROAD PROCEED AND JOIN LAURIE ROAD, DROP AND LOAD, TURN RIGHT INTO R25, PROCEED AND TURN LEFT INTO ZUURFONTEIN ROAD, PROCEED STRAIGHT, TURN LEFT INTO ALLENDALE ROAD DROP OFF, TURN RIGHT INTO MADUNA STREET DROP OFF PROCEED AND TURN RIGHT INTO PHOMOLONG TAXI RANK DROP OFF AND LOAD. IN RETURN: EROM PHOMOLONG TAXI RANK TURN RIGHT INTO SONGO ROAD. TURN RIGHT INTO

IN RETURN: FROM PHOMOLONG TAXI RANK TURN RIGHT INTO SONGO ROAD, TURN RIGHT INTO ZUURFONTEIN ROAD, TURN LEFT INTO R25 PROCEED AND TURN LEFT INTO LEONDALE ROAD DROP OFF PROCEED AND JOIN BESTCHANA ROAD DROP OFF, TURN RIGHT INTO TERRACE ROAD DROP OFF, TURN LEFT INTO PALLISER ROAD DROP OFF, TURN RIGHT INTO EDENDALE ROAD DROP OFF PROCEED AND JOIN HENDRICK POTGIETER STREET DROP OFF, TURN LEFT INTO VOORTREKKER AVENUE ALONG THE ROUTE DROP OFF AND TURN RIGHT INTO EDENVALE JABULA TAXI RANK.

- 7.1.1.2 TEMBISA THITENG TAXI RANK (Origin), GERMISTON MAIN TAXI RANK (Destination) -GPEMMLETA1524(1205LZ1000HW00051713)FROM TEMBISA THITENG TAXI RANK LOAD, PROCEED STRAIGHT AND JOIN ANDREW MAPHETHU DRIVE, PROCEED STRAIGHT AND JOIN ZUURFONTEIN ROAD ALONG THE ROUTE DROP OFF AND LOAD, PROCEED STRAIGHT AND JOIN ISANDO ROAD, TURN RIGHT INTO BRABAZON ROAD AND TURN LEFT INTO SHELTON ROAD AND TURN RIGHT INTO HERMAN ROAD ALONG THE ROUTE DROP OFF AND LOAD, PROCEED AND TURN LEFT INTO VAN RIEBEECK AVENUE PROCEED AND JOIN SHAMROCK STREET DROP OFF AND LOAD, TURN RIGHT INTO JOHAN RISSIK STREET DROP OFF, TURN LEFT INTO VICTORIA STREET DROP OFF, TURN LEFT INTO KNOX STREET DROP OFF, TURN RIGHT INTO RAILWAY STREET DROP OFF, TURN LEFT INTO GERMISTON TAXI RANK DROP OFF AND LOAD. RETURN BACK THE SAME ROUTE TO TEMBISA THITENG TAXI RANK.
- 7.1.1.2 TEMBISA THITENG TAXI RANK (Origin), MEADOWDALE HYPERAMA SHOPPING CENTRE TAXI RANK (Destination) - GPEMMLETA1525(1205LZ1000HW00051714)FROM TEMBISA THITENG TAXI RANK LOAD, TURN LEFT INTO ANDREW MAPHETHU STREET, PROCEED AND JOIN ZUURFONTEIN ROAD DROP OFF AND LOAD, PROCEED AND JOIN ISANDO ROAD TURN RIGHT INTO ELECTRON ROAD, PROCEED INTO HERMAN STREET DROP OFF PROCEED STRAIGHT INTO MEADOWDALE HYPERAMA SHOPPING CENTRE TAXI RANK DROP OFF AND LOAD RETURN BACK THE SAME ROUTE TO TEMBISA THITENG TAXI RANK.
- 7.1.1.2 TEMBISA THITENG TAXI RANK (Origin), MODDERFONTEIN TAXI RANK (Destination) -GPEMMLETA1526(1000J61203EF00051715)FROM TEMBISA THITENG TAXI RANK LOAD, TURN LEFT INTO ANDREW MAPHETHU STREET PROCEED AND JOIN ZUURFONTEIN ROAD DROP OFF AND LOAD, TURN LEFT INTO R25, TURN RIGHT INTO VALLEY ROAD DROP OFF AND LOAD, PROCEED AND JOIN ANZWERY ROAD DROP OFF AND LOAD, PROCEED AND JOIN CENTENARY ROAD DROP OFF AND LOAD, PROCEED AND JOIN JOHANNESBURG ROAD DROP OFF AND LOAD, TURN RIGHT INTO HEREFORD ROAD DROP OFF AND LOAD, TURN LEFT INTO LONG MEADOW BLVD, PROCEED TURN LEFT INTO MODDERFONTEIN ROAD R25, PROCEED AND TURN LEFT INTO JOHANNESBURG ROAD, PROCEED AND JOIN CENTENARY ROAD TURN LEFT INTO HIGH STREET PROCEED AND TURN LEFT INTO, AND JOIN VELD STREET PROCEED STRAIGHT INTO MODDERFONTEIN TAXI RANK DROP OFF AND LOAD, RETURN BACK THE SAME ROUTE TO TEMBISA THITENG TAXI RANK.
- 7.1.1.2 PHOMOLONG TAXI RANK (Origin), MODDERFONTEIN TAXI RANK (Destination) -GPEMMLETA1526A1(1000J61203EF00051716)FROM PHOMOLONG TAXI RANK LOAD, TURN LEFT INTO ANDREW MAPHETHU STREET PROCEED AND JOIN ZUURFONTEIN ROAD DROP OFF AND LOAD, TURN LEFT INTO R25, TURN RIGHT INTO VALLEY ROAD DROP OFF AND LOAD, PROCEED AND JOIN ANZWERY ROAD DROP OFF AND LOAD, PROCEED AND JOIN CENTENARY ROAD DROP OFF AND LOAD, PROCEED AND JOIN JOHANNESBURG ROAD DROP OFF AND LOAD, TURN RIGHT INTO HEREFORD ROAD DROP OFF AND LOAD, TURN LEFT INTO LONG MEADOW BLVD, PROCEED TURN LEFT INTO MODDERFONTEIN ROAD R25, PROCEED AND TURN LEFT INTO JOHANNESBURG ROAD, PROCEED AND JOIN CENTENARY ROAD TURN LEFT INTO HIGH STREET PROCEED AND TURN LEFT INTO, AND JOIN VELD STREET PROCEED STRAIGHT INTO MODDERFONTEIN TAXI RANK DROP OFF AND LOAD, RETURN BACK THE SAME ROUTE TO PHOMOLONG TAXI RANK.
- 7.1.1.2 (LETHABONG) EDENVALE EASTLEIGH COMMUTERS TAXI RANK (Origin), IVORY PARK EXTENSION 2 (EMTHONJENI TAXI RANK) EXTENSION 3 KOPANONG TAXI RANK (Destination) -GPEMMLETA1527(10009Y1205LX10051717)FROM EDENVALE EASTLEIGH COMMUTERS TAXI RANK LOAD, PROCEED AND JOIN EDENDALE ROAD PROCEED AND TURN LEFT INTO PALLISER STREET, PROCEED TURN RIGHT INTO TERRACE ROAD, PROCEED AND TURN LEFT INTO BETSHANA ROAD PROCEED AND JOIN LAURIE ROAD DROP OFF AND LOAD, TURN RIGHT INTO R25 PROCEED AND TURN LEFT INTO ZUURFONTEIN ROAD DROP OFF AND LOAD, TURN RIGHT INTO ALLENDALE ROAD DROP OFF AND LOAD, PROCEED AND TURN RIGHT INTO REPUBLIC ROAD DROP OFF AND LOAD, PROCEED STRAIGHT AND JOIN MODDERFONTEIN ROAD DROP OFF AND LOAD, PROCEED AND JOIN FALCONPATREL ROAD DROP OFF AND LOAD PROCEED STRAIGHT INTO IVORY PARK EXTENISON 3 KOPANONG TAXI RANK DROP OFF AND LOAD, RETURN BACK THE SAME ROUTE UNTIL MODDERFONTEIN ROAD, TURN LEFT INTO ANGEL FISH DRIVE DROP OFF AND LOAD, PROCEED STRAIGHT INTO IVORY PARK EXTENSION 2 EMTHONJENI TAXI RANK DROP OFF AND LOAD, RETURN BACK THE SAME ROUTE TO ALL THESE DEPARTURE POINTS.
- 7.1.1.2 EDENVALE EDENMALL TAXI RANK (Origin), IVORY PARK EXTENSION 2 (EMTHONJENI TAXI RANK) EXTENSION 3 KOPANONG TAXI RANK (Destination) GPEMMLETA1528(10009Y1000JK10051718)FROM EDENVALE EDENMALL TAXI RANK LOAD, PROCEED AND JOIN EDENDALE ROAD PROCEED AND TURN LEFT INTO PALLISER STREET, PROCEED TURN RIGHT INTO TERRACE ROAD, PROCEED AND TURN LEFT INTO BETSHANA ROAD PROCEED AND JOIN LAURIE ROAD DROP AND LOAD, TURN RIGHT INTO R25 PROCEED AND TURN LEFT INTO ZUURFONTEIN ROAD DROP OFF AND LOAD, TURN LEFT INTO ALLENDALE ROAD DROP OFF AND LOAD, PROCEED AND TURN RIGHT INTO REPUBLIC ROAD DROP OFF AND LOAD, PROCEED STRAIGHT AND JOIN MODDERFONTEIN ROAD DROP OFF AND LOAD, PROCEED AND JOIN FALCONPATREL ROAD DROP OFF AND LOAD, RETURN BACK THE SAME ROUTE UNTIL MODDERFONTEIN ROAD, TURN LEFT INTO ANGEL FISH DRIVE DROP OFF AND LOAD, PROCEED STRAIGHT INTO IVORY PARK EXTENSION 2 EMTHONJENI TAXI RANK DROP OFF

AND LOAD, RETURN BACK THE SAME ROUTE TO EDENVALE EDENMALL TAXI RANK.

- 7.1.1.2 EDENVALE BETSCHANA TAXI RANK (Origin), IVORY PARK EXTENSION 2 (EMTHONJENI TAXI RANK) EXTENSION 3 KOPANONG TAXI RANK (Destination) GPEMM(LETA)1529(10009Y1000JJ10051719)FROM BETSCHANA TAXI RANK LOAD, PROCEED AND JOIN VOORTREKKER AVENUE PROCEED AND TURN RIGHT INTO HEDRICK POTGIETER STREET, PROCEED AND JOIN ENDENDALE ROAD, PROCEED AND TURN LEFT INTO PALLISER ROAD, PROCEED AND TURN RIGHT INTO TERRECE ROAD PROCEED TURN LEFT INTO BETSHCHANA PROCEED AND JOIN LAURIE ROAD DROP AND LOAD, TURN RIGHT INTO R25 PROCEED AND TURN LEFT INTO ZUURFONTEIN ROAD DROP OFF AND LOAD, TURN LEFT INTO ALLENDALE ROAD DROP OFF AND LOAD, PROCEED AND TURN RIGHT INTO REPUBLIC ROAD DROP OFF AND LOAD, PROCEED STRAIGHT AND JOIN MODDERFONTEIN ROAD DROP OFF AND LOAD, PROCEED AND TURN RIGHT INTO REPUBLIC ROAD DROP OFF AND LOAD, PROCEED STRAIGHT AND JOIN MODDERFONTEIN ROAD DROP OFF AND LOAD, PROCEED AND TURN RIGHT INTO IVORY PARK EXTENSION 3 KOPANONG TAXI RANK DROP OFF AND LOAD, RETURN BACK THE SAME ROUTE UNTIL MODDERFONTEIN ROAD, TURN LEFT INTO ANGEL FISH DRIVE DROP OFF AND LOAD, PROCEED STRAIGHT INTO IVORY PARK EXTENSION 2 EMTHONJENI TAXI RANK DROP OFF AND LOAD, RETURN BACK THE SAME ROUTE TO EDENVALE BETSCHANA TAXI RANK.
- 7.1.1.2 EDENVALE JABULA TAXI RANK (Origin), IVORY PARK EXTENSION 2 (EMTHONJENI TAXI RANK) EXTENSION 3 KOPANONG TAXI RANK (Destination) GPEMMLETA1530(10009Y1000JJ10051720)FROM EDENVALE JABULA TAXI RANK LOAD, PROCEED AND JOIN VAN RIEBEECK AVENUE PROCEED AND TURN RIGHT INTO TERRECE ROAD PROCEED AND TURN LEFT INTO BETSCHANA ROAD PROCEED AND JOIN LAURIE ROAD, DROP AND LOAD, TURN RIGHT INTO R25 PROCEED AND TURN LEFT INTO ZUURFONTEIN ROAD DROP OFF AND LOAD, TURN RIGHT INTO R25 PROCEED AND TURN LEFT INTO ZUURFONTEIN ROAD DROP OFF AND LOAD, TURN LEFT INTO ALLENDALE ROAD DROP OFF AND LOAD, PROCEED AND TURN RIGHT INTO REPUBLIC ROAD DROP OFF AND LOAD, PROCEED STRAIGHT AND JOIN MODDERFONTEIN ROAD DROP OFF AND LOAD, PROCEED AND JOIN FALCONPATREL ROAD DROP OFF AND LOAD PROCEED STRAIGHT INTO IVORY PARK EXTENSION 3 KOPANONG TAXI RANK DROP OFF AND LOAD,AND RETURN BACK THE SAME ROUTE UNTIL MODDERFONTEIN ROAD, TURN LEFT INTO ANGEL FISH DRIVE DROP OFF AND LOAD, PROCEED STRAIGHT INTO IVORY PARK EXTENSION 2 EMTHONJENI TAXI RANK DROP OFF AND LOAD, RETURN BACK THE SAME ROUTE TO EDENVALE JABULA TAXI RANK.
- 7.1.1.2 BETSCHANA TAXI RANK (Origin), GERMISTON MAIN TAXI RANK (Destination) -GPEMMLETA1516(1001MO1001MM00051721)FROM BETSCHANA TAXI RANK LOAD, PROCEED STRAIGHT INTO TERRACE ROAD, TURN LEFT INTO PALLISER ROAD PROCEED AND JOIN HORWOOD ROAD TURN LEFT INTO VAN RIEBEECK AVENUE, PROCEED AND JOIN SHAMROCK ROAD, ALONG THE ROUTE DROP OFF AND LOAD, PROCEED AND TURN RIGHT INTO JOHAN ROAD DROP OFF AND LOAD, PROCEED AND JOIN VICTORIA ROAD DROP OFF, TURN LEFT INTO KNOX STREET DROP OFF, TURN RIGHT INTO RAILWAY STREET ALONG THE ROUTE DROP OFF, AND TURN RIGHT INTO GERMISTON TAXI RANK DROP OFF AND LOAD, RETURN BACK THE SAME ROUTE TO BETSCHANA TAXI RANK.
- 7.1.1.2 TSAKA TAXI RANK (Origin), GERMISTON MAIN TAXI RANK (Destination) -GPEMMLETA1517(1001MP1001MM00051722)FROM TSAKA TAXI RANK LOAD, PROCEED STRAIGHT INTO TERRACE ROAD, TURN LEFT INTO PALLISER ROAD PROCEED AND JOIN HORWOOD ROAD TURN LEFT INTO VAN RIEBEECK AVENUE, PROCEED AND JOIN SHAMROCK ROAD, ALONG THE ROUTE DROP OFF, PROCEED AND TURN RIGHT INTO JOHAN ROAD DROP OFF, PROCEED AND JOIN VICTORIA ROAD DROP OFF, TURN LEFT INTO KNOX STREET DROP OFF, TURN RIGHT INTO RAILWAY STREET ALONG THE ROUTE DROP OFF AND LOAD, AND TURN RIGHT INTO GERMISTON TAXI RANK DROP OFF AND LOAD, RETURN BACK THE SAME ROUTE TO TSAKA TAXI RANK.
- 7.1.1.3 (SEBENZA INDUSTRIAL AREA) BETSCHANA TAXI RANK (Origin), JOHANNESBURG KRUIS STREET TEMPORARY ALLOCATED TAXI RANK (Destination) - GPEMM(LETA)1518(1001MQ1001ME10051723)FROM (SEBENZA INDUSTRIAL AREA) BETSCHANA LOAD, TURN RIGHT INTO TERRACE ROAD AND TURN LEFT INTO PALLISER STREET, PROCEED AND TURN RIGHT HOMESTIS ROAD, TURN LEFT INTO VAN RIEBEECK AVENUE, TURN RIGHT INTO R25 PROCEED AND JOIN KITCHNER AVENUE, PASS BEZUIDENHOUT STREET, PASS JEPPE POLICE STATION, PROCEED AND JOIN COMMISSIONER STREET DROP OFF, TURN RIGHT INTO TROYE STREET, TURN LEFT INTO PRITCHARD STREET, ALONG THE ROUTE DROP OFF PROCEED STRAIGHT AND TURN LEFT INTO KRUIS STREET TEMPORARY ALLOCATED TAXI RANK DROP OFF AND LOAD. IN RETURN: FROM KRUIS STREET TEMPORARY ALLOCATED TAXI RANK, TURN LEFT INTO MARKET STREET PROCEED STRAIGHT AND PASS JEPPE POLICE STATION, PROCEED AND JOIN KITCHNER AVENUE PROCEED AND JOIN R25 PROCEED STRAIGHT TURN LEFT INTO VAN RIEBEECK AVENUE PROCEED AND TURN RIGHT INTO HOMESTEAD PROCEED AND TURN LEFT INTO HARRIS ROAD, PROCEED AND TURN RIGHT INTO HOMESTEAD PROCEED AND TURN LEFT INTO HARRIS ROAD, PROCEED STRAIGHT INTO BETSCHANA TAXI RANK.
- 7.1.1.3 (SEBENZA INDUSTRIAL AREA) TSAKA TAXI RANK (Origin), JOHANNESBURG KRUIS STREET TEMPORARY ALLOCATED TAXI RANK (Destination) - GPEMMLETA1519(1001MR1001ME10051724)FROM (SEBENZA INDUSTRIAL AREA) TSAKA TAXI RANK LOAD, TURN RIGHT INTO TERRACE ROAD AND TURN LEFT INTO PALLISER STREET, PROCEED AND TURN RIGHT HOMESTIS ROAD, TURN LEFT INTO VAN RIEBEECK AVENUE, TURN RIGHT INTO R25 PROCEED AND JOIN KITCHNER AVENUE, PASS BEZUIDENHOUT STREET, PASS JEPPE POLICE STATION, PROCEED AND JOIN COMMISSIONER STREET DROP OFF, TURN RIGHT INTO TROYE STREET, TURN LEFT INTO PRITCHARD STREET, ALONG THE ROUTE DROP OFF PROCEED STRAIGHT AND

7

TURN LEFT INTO KRUIS STREET TEMPORARY ALLOCATED TAXI RANK DROP OFF AND LOAD. IN RETURN: FROM KRUIS STREET TEMPORARY ALLOCATED TAXI RANK, TURN LEFT INTO MARKET STREET PROCEED STRAIGHT AND PASS JEPPE POLICE STATION, PROCEED AND JOIN KITCHNER AVENUE PROCEED AND JOIN R25 PROCEED STRAIGHT TURN LEFT INTO VAN RIEBEECK AVENUE PROCEED AND TURN RIGHT INTO HOMESTEAD PROCEED AND TURN LEFT INTO HARRIS ROAD, PROCEED STRAIGHT INTO BETSHANA TAXI RANK.

1) AOGPGP0111530 2) NJ MOHLALA 5406235396086 6

4) LGPGP0134913 Replacement of Vehicle6)

 3) 980 KHANYA STREET, TSAKANE, BRAKPAN, 1575 GREATER BRAKPAN TAXI ASSOCIATION
 5) 1 x 11 (Seating)

Gazette Number: INCR/DECR 039 (21 Jun 2012)

- 7.1.) Proposed List of Routes
- 7.1.1.) Minibus taxi-type service
- 7.1.1.1. GELUKSDAL BLUE TAXI RANK (Origin), BRAKPAN STATION TAXI RANK (Destination) -GPEMM(GBTA)0804(1001ZW1001ZV00056514)FROM GELUKSDAL BLUE TAXI RANK LOAD, PROCEED STRAIGHT INTO UITTOG AVENUE, TURN RIGHT GELUKSDAL ROAD, TURN LEFT INTO 12TH ROAD DROP OFF AND LOAD ALONG THE ROUTE, TURN LEFT INTO ERGO ROAD DROP OFF AND LOAD ALONG THE ROUTE, PROCEED STRAIGHT AND JOIN LEMMER ROAD DROP OFF AND LOAD ALONG THE ROUTE, TURN RIGHT INTO GOODS ROAD DROP OFF AND LOAD ALONG THE ROUTE, TURN RIGHT INTO GOODS ROAD DROP OFF AND LOAD ALONG THE ROUTE TURN RIGHT INTO STOFFBERG AVENUE DROP OFF AND LOAD ALONG THE ROUTE, PROCEED STRAIGHT AND TURN LEFT INTO CAVENDISH AVENUE ROP OFF AND LOAD ALONG THE ROUTE, TRAIGHT AND TURN LEFT INTO CAVENDISH AVENUE ROP OFF AND LOAD, TURN LEFT INTO VOORTREKKER STREET DROP OFF AND LOAD, PROCEED STRIAGHT AND TURN LEFT INTO STATION ROAD DROP OFF AND LOAD, PROCEED STRAIGHT INTO BRAKPAN STATION TAXI RANK DROP OFF AND LOAD AND RETURN BACK SAME ROUTE TO GELUKSDAL BLUE TAXI RANK.
- 7.1.1.2. GELUKSDAL BLUE TAXI RANK (Origin), BRAKPAN STATION TAXI RANK (Destination) -GPEMM(GBTA)0804A1(1001ZW1001ZV00056515)FROM GELUKSDAL BLUE TAXI RANK TAXI LOAD, PROCEED STRAIGHT INTO UITTOG AVENUE, TURN RIGHT INTO RHEUMANELLA DRIVE, TURN LEFT INTO GELUKSDAL ROAD, TURN RIGHT INTO HEIDELBERG ROAD, TURN RIGHT INTO KOOT STREET DROP OFF AND LOAD, PROCEED STRAIGHT AND JOIN DENNER ROAD, DROP OFF AND LOAD, PROCED STRAIGHT AND JOIN GOODS ROAD, TURN RIGHT INTO STOFFBERG AVENUE DROP OFF AND LOAD ALONG THE ROUTE, PROCEED STRAIGHT AND TURN LEFT INTO CAVENDISH AVENUE ROP OFF AND LOAD , TURN LEFT INTO VOORTREKKER STREET DROP OFF AND LOAD, PROCEED STRIAGHT AND TURN LEFT INTO STATION ROAD DROP OFF AND LOAD, PROCEED STRAIGHT INTO BRAKPAN STATION TAXI RANK DROP OFF AND LOAD AND RETURN BACK SAME ROUTE TO GELUKSDAL BLUE TAXI RANK.
 - в
- 7.1.1.3. GELUKSDAL BLUE TAXI RANK (Origin), BRAKPAN STATION TAXI RANK (Destination) -GPEMM(GBTA)0804A2(1001ZW1001ZV00056516)FROM GELUKSDAL BLUE TAXI RANK TAXI LOAD, PROCEED STRAIGHT INTO UITTOG AVENUE, TURN RIGHT INTO RUTH FIRST STREET, TURN RIGHT INTI KENNETH WILLIAMS DRIVE, TUTRN LEFT INTO RHEUMANELLA DRIVE, TURN LEFT INTO GELUKSDAL ROAD, TURN RIGHT INTO HEIDELBERG ROAD, TURN RIGHT INTO KOOT STREET DROP OFF AND LOAD, PROCEED STRAIGHT AND JOIN DENNER ROAD, DROP OFF AND LOAD, PROCED STRAIGHT AND JOIN GOODS ROAD, TURN RIGHT INTO STOFFBERG AVENUE DROP OFF AND LOAD ALONG THE ROUTE ,PROCEED STRAIGHT AND TURN LEFT INTO CAVENDISH AVENUE ROP OFF AND LOAD, TURN LEFT INTO VOORTREKKER STREET DROP OFF AND LOAD, PROCEED STRAIGHT AND TURN LEFT INTO STATION ROAD DROP OFF AND LOAD,PROCEED STRAIGHT INTO BRAKPAN STATION TAXI RANK DROP OFF AND LOAD AND RETURN BACK SAME ROUTE TO GELUKSDAL BLUE TAXI RANK.
- 7.1.1.4. GELUKSDAL BLUE TAXI RANK (Origin), CARNIVAL CITY TAXI RANK (Destination) -GPEMM(GBTA)0805(1001ZW1001ZX00056517)FROM GELUKSDAL BLUE TAXI RANK TAXI LOAD, PROCEED STRAIGHT INTO UITTOG AVENUE, TURN LEFT INTO GELUKSDAL ROAD, PROCEED STRAIGHT AND TURN RIGHT INTO HEIDELBURG ROAD, TURN LEFT INTO AIRPORT ROAD DROP OFF, PROCEED STRAIGHT AND TURN LEFT INTO ELSBURG ROAD, TURN RIGHT INTO CARNIVAL CITY TAXI RANK DROP OFF AND LOAD AND RETURN BACK SAME ROUTE TO GELUKSDAL BLUE TAXI RANK.
- 7.1.1.5. GELUKSDAL BLUE TAXI RANK (Origin), DUNSWART STATION TAXI RANK (Destination) -GPEMM(GBTA)0806(1001ZW1001JS00056518)FROM GELUKSDAL BLUE TAXI RANK TAXI LOAD, PROCEED STRAIGHT INTO UITTOG AVENUE, TURN LEFT INTO GELUKSDAL ROAD, TURN RIGHT INTO HEILDELBURG ROAD PROCEED STRAIGHT AND TURN LEFT INTO AIRPORT ROAD DROP OFF AND LOAD, TURN RIGHT INTO VAN DYK ROAD, PROCEED STRAIGHT INTO BARRY MARAIS DRIVE, TURN RIGHT COMMISSIONER STREET DROP OFF, TURN LEFT INTO MAIN REEF ROAD TURN LEFT INTO DUNSWART STATION TAXI RANK DROP OFF AND LOAD AND RETURN BACK SAME ROUTE TO GELUKSDAL BLUE TAXI RANK.

- 7.1.1.6. TSAKANE MAIN TAXI RANK (Origin), HEIDELBERG TAXI RANK* (Destination) -GPEMM(GBTA)0808(1001ZZ1001WM10056519)FROM TSAKANE TAXI RANK LOAD,PROCEED STRAIGHT AND JOIN GELUKSDAL ROAD,TURN LEFT INTO R23,TURN LEFT INTO LOUW STREET,TURN RIGHT INTO JACOBS STREET,TURN LEFT INTO VOORTREKKER STREET,PROCEED STRAIGHT INTO HEIDELBERG TAXI RANK DROP OFF AND LOAD AND RETURN BACK SAME ROUTE TO TSAKANE TAXI RANK.
- 7.1.1.7. BRAKPAN STATION TAXI RANK (Origin), BOSMAN STATION MAIN TAXI RANK (Destination) -GPEMM(GBTA)0809(1001ZV1001RS10056520)FROM BRAKPAN STATION TAXI RANK LOAD, TURN LEFT INTO STATION ROAD, PROCEED STRAIGHT INTO MAIN REEF ROAD, TURN RIGHT INTO SNAKE ROAD, TURN LEFT INTO PRETORIA ROAD, TURN RIGHT INTO GREAT NORTH ROAD ,PROCEED STRAIGHT AND TURN RIGHT INTO BRAND WOOD PARK, TURN RIGHT INTO R21,PROCEED STRAIGHT AND JOIN VAN DER WALT STREET, TURN LEFT INTO RAILWAY STREET, TURN RIGHT INTO BOSMAN STREET,PROCEED STRAIGHT INTO PRETORIA STATION BOSMAN TAXI RANK DROP OFF AND LOAD AND RETURN BACK SAME ROUTE TO BRAKPAN STATION TAXI RANK.
- 7.1.1.8. BRAKPAN STATION TAXI RANK (Origin), PRETORIA PUTLA TAXI RANK (Destination) -GPEMM(GBTA)0810(1001ZV10020410056521)FROM BRAKPAN STATION TAXI RANK LOAD, TURN LEFT STATION ROAD, PROCEED STRAIGHT INTO MAIN REEF ROAD, TURN RIGHT INTO SNAKE ROAD, TURN LEFT INTO PRETORIA ROAD, TURN RIGHT INTO GREAT NORTH ROAD , PROCEED STRAIGHT AND TURN RIGHT INTO BRAND WOOD PARK, TURN RIGHT INTO R21, PROCEED STRAIGHT AND JOIN VAN DER WALT STREET, TURN RIGHT INTO BOOM STREET, TURN LEFT INTO H.F. VERWOERD ROAD , TURN RIGHT INTO PUTLA TAXI RANK DROP OFF AND LOAD AND RETURN BACK SAME ROUTE TO BRAKPAN STATION TAXI RANK
- 7.1.1.9. BRAKPAN STATION TAXI RANK (Origin), PRETORIA PUTLA TAXI RANK (Destination) -GPEMM(GBTA)0810A1(1001ZV10020410056522)FROM BRAKPAN STATION TAXI RANK LOAD, TURN LEFT STATION ROAD, PROCEED STRAIGHT INTO MAIN REEF ROAD, TURN RIGHT INTO SNAKE ROAD, TURN LEFT INTO PRETORIA ROAD, TURN RIGHT INTO GREAT NORTH ROAD, PROCEED STRAIGHT AND TURN RIGHT INTO BRAND WOOD PARK, TURN RIGHT INTO R23, PROCEED STRAIGHT AND TURN RIGHT INTO PRETORIA ROAD, DROP OFF AT OAKMOOR EAST TAXI RANK, PROCEED STRAIGHT AND TURN RIGHT INTO OLIFANTSFONTEIN ROAD, ON RAMP INTO R21, PROCEED STRAIGHT AND JOIN VAN DER WALT STREET, TURN RIGHT INTO BOOM STREET, TURN LEFT INTO H.F. VERWOERD ROAD, TURN RIGHT INTO PUTLA TAXI RANK DROP OFF AND LOAD AND RETURN BACK SAME ROUTE TO BRAKPAN STATION TAXI RANK.
- 7.1.1.1 TSAKANE MAIN TAXI RANK (Origin), MEYERTON TAXI RANK (MEYERTON) (Destination) -GPEMM(GBTA)0811(1001ZZ10002J10056523)FROM TSAKANE MAIN TAXI RANK TURN RIGHT INTO BLACK ROAD, TURN RIGHT INTO NDABA STREET, PROCEED STRAIGHT INTO 12TH ROAD, TURN LEFT INTO GELUKSDAL ROAD, TURN LEFT INTO HEIDELBURG ROAD, PROCEED STRAIGHT AND TURN RIGHT INTO R550, TURN LEFT INTO M6, PROCEED STRAIGHT INTO DALESIDE DROP OFF, PROCEED STRAIGHT INTO MEYERTON TAXI RANK DROP OFF AND LOAD AND RETURN BACK SAME ROUTE TO TSAKANE MAIN TAXI RANK.
- 7.1.1.1 TSAKANE MAIN TAXI RANK (Origin), BRAKPAN STATION TAXI RANK (Destination) -GPEMM(GBTA)0812(1001ZZ1001ZV00056524)FROM TSAKANE TOWNSHIP PROCEED STRAIGHT INTO BLACK ROAD,TURN LEFT INTO VLAKFONTEIN DROP OFF AND LOAD, TURN RIGHT INTO 12TH ROAD DROP OFF AND LOAD,TURN LEFT INTO ERGO ROAD DROP OFF AND LOAD, TURN LEFT INTO LEMMER ROAD DROP OFF AND LOAD,TURN RIGHT INTO GOODS ROAD DROP OFF AND LOAD,TURN RIGHT INTO STOFBERG ROAD,TURN LEFT INTO CAVENDISH ROAD DROP OFF AND LOAD,TURN LEFT INTO VOORTREKKER DROP OFF,TURN LEFT INTOO STATION ROAD DROP OFF,PROCEED STRAIGHT INTO BRAKPAN STATION TAXI RANK DROP OFF AND LOD AND RETURN BACK SAME ROUTE TO TSAKANE TOWNSHIP.
- 7.1.1.1 TSAKANE MAIN TAXI RANK (Origin), BRAKPAN STATION TAXI RANK (Destination) -GPEMM(GBTA)0812A1(1001ZZ1001ZV00056525)FROM TSAKANE TOWNSHIP PROCEED STRAIGHT INTO BLACK ROAD,TURN LEFT INTO VLAKFONTEIN DROP OFF AND LOAD, ,TURN RIGHT INTO 12TH ROAD DROP OFF AND LOAD,TURN RIGHT INTO KWA THEMA ROAD,PROCEED STRAIGHT AND JOIN RIETVILLE ,TURNN LEFT INTO PRINCE GEORGE STREET DROP OFF AND LOAD,TURN LEFT INTO STOFFBERG STREET,TURN RIGHT INTO STATION ROAD,PROCEED STRAIGHT INTO BRAKPAN STATION TAXI RANK DROP OFF AND LOAD AND RETURN BACK SAME ROUTE TO TSAKANE TOWNSHIP..
- 7.1.1.1 BRAKPAN STATION TAXI RANK (Origin), GERMISTON MAIN TAXI RANK (Destination) -GPEMM(GBTA)0815(1001ZV1001MM00056526)FROM GREATER BRAKPAN STATION TAXI RANK LOAD,TURN LEFT INTO STATION ROAD,TURN LEFT INTO VOORTREKKER, TURN LEFT INTO VAN DER WALT STREET,TURN RIGHT INTO HENDRICK POTGIETER,PROCEED STRAIGHT INTO ATHLONE SDTREET,PROCEED STRAIGHT INTO AIRPORT ROAD DROP OFF AND LOAD,PROCEED STRAIGHT INTO JUBILEE STREET, TURN LEFT INTO LEEUWKOP ROAD ,TURN ROIGHT INTO M46 WEST,TURN RIGHT INTO RAILWAY STREET,TURN RIGHT INTO

GERMISTON STATION TAXI RANK DROP OFF AND LOAD AND RETURN BACK SAME ROUTE TO GREATER BRAKPAN STATION TAXI RANK.

- 7.1.1.1 CARNIVAL CITY TAXI RANK (Origin), JOHANNERSBURG CNR.WANDERERS STREET & NOORD STREET TEMPORARY ALLOCATED TAXI RANK (Destination) - GPEMM(GBTA)0816(1001ZX10020510056527)FROM CARNIVAL CASINO TAXI RANK LOAD,TURN LEFT INTO R554,TURN LEFT INTO R23,TURN LEFT N17, OFF RAMP,TURN LEFT INTO PRETORIA ROAD,TURN LEFT INTO M2,TURN LEFT JOE SLOVO DRIVE,TURN LEFT INTO ANDERSON STREET,TURN RIGHT INTO TROYE STREET DROP OFF,TURN LEFT INTO COMMISSIONER STREET DROP OFF, TURN RIGHT INTO VON WEILLEIGH STREET DROP OFF, KLEIN STREET DROP OFF, TURN LEFT PLEIN DROP OFF, TURN RIGHT INTO WANDERERS STREET DROP OFF AND LOAD IN CORNER WANDERERS AND NOORD STREET AND RETURN BACK SAME ROUTE TO CARNIVAL CITY CASINO TAXI RANK.
- 7.1.1.1 MALANDELA TAXI RANK (Origin), DUNSWART STATION TAXI RANK (Destination) -GPEMM(GBTA)0817(1002061001JS00056528)FROM MALANDELA TAXI RANK LOAD, TURN LEFT INTO ZULU, PROCEED STRAIGHT INTO 12TH ROAD, TURN LEFT INTO GELUKSDAL ROAD, TURN RIGHT INTO HEIDELBURG ROAD, TURN LEFT INTO AIRPORT ROAD, TURN RIGHT INTO BARRY MARAIS ROAD, PROCEED STRAIGHT AND JOIN COMMISSIONER DROP OFF AND LOAD, TURN LEFT INTO MAIN REEF ROAD, TURN LEFT INTO DUNSWART TAXI RANK DROP OFF AN DLOAD AND RETURN BACK SAME ROUTE TO MALANDELA TAXI RANK.
- 7.1.1.1 MALANDELA TAXI RANK (Origin), DUNSWART STATION TAXI RANK (Destination) -GPEMM(GBTA)0817A1(1002061001JS00056529)FROM MALANDELA TAXI RANK LOAD, TURN LEFT INTO ZULU, PROCEED STRAIGHT INTO 12TH ROAD, TURN LEFT INTO GELUKSDAL ROAD, TURN RIGHT INTO HEIDELBURG ROAD, TURN LEFT INTO ELSBURG ROAD, PROCEED STRAIGHT INTO CARNIVAL CITY DROP OFF, TURN RIGHT INTO VAN DYK ROAD, TURN LEFT INTO AIRPORT ROAD, TURN RIGHT INTO BARRY MARAIS ROAD, PROCEED STRAIGHT AND JOIN COMMISSIONER DROP OFF AND LOAD, TURN LEFT INTO MAIN REEF ROAD, TURN LEFT INTO DUNSWART TAXI RANK DROP OFF AN DLOAD AND RETURN BACK SAME ROUTE TO MALANDELA TAXI RANK.
- 7.1.1.1 TSAKANE MAIN TAXI RANK (Origin), VOSLOORUS TRANSFER TAXI RANK (Destination) -GPEMM(GBTA)0819(1001ZZ1001OV00056530)FROM TSAKANE MAIN TAXI RANK LOAD, TURN LEFT INTO VLAKFONTEIN ROAD, TURN LEFT INTO 12TH ROAD, TURN RIGHT INTO GELUKSDAL ROAD, TURN LEFT INTO HEIDELBERG ROAD, TURN RIGHT INTO R550, TURN RIGHT INTO DIANA ROAD, TURN RIGHT INTO R103, TUR N LEFT INTO BARRY MARAIS ROAD, TURN LET INTO VOSLOORUS TRANSFER TAXI RANLK DROP OFF AND LOAD AND RETURN BACK SAME ROUTE TO TSAKANE MAIN TAXI RANK.
- 7.1.1.1 TSAKANE MAIN TAXI RANK (Origin), VOSLOORUS TRANSFER TAXI RANK (Destination) -GPEMM(GBTA)0819A1(1001ZZ1001OV00056531)FROM TSAKANE MAIN TAXI RANK LOAD,TURN LEFT INTO VLAKFONTEIN ROAD,TURN RIGHT INTO 12TH ROAD,TURN LEFT INTO ERGO ROAD,TURN LEFT INTO SPRINGS ROAD,PROCEED STRAIGHT AND JOIN R554,TURN LEFT INTO BARRY MARAIS ROAD,TURN LEFT INTO VOSLOORUS TRANSFER TAXI RANK DROP OFF AND LOAD AND RETURN BACK SAME ROUTE TO TSAKANE MAIN TAXI RANK.
- 7.1.1.1 TSAKANE MAIN TAXI RANK (Origin), DUNSWART STATION TAXI RANK (Destination) -GPEMM(GBTA)0820(1001ZZ1001JS00056532)FROM TAXI TSAKANE MAIN RANK LOAD, TURN LEFT INTO VLAKFONTEIN ROAD, TURN RIGHT INTO 12TH ROAD, TURN LEFT INTO ERGO ROAD, TURN LEFT INTO N17, TURN RIGHT INTO HEIDELBURG ROAD, TURN LEFT INTO AIRPORT ROAD, TURN RIGHT INTO BARRY MARAIS ROAD DROP OFF, PROCEED STRAIGHT AND TURN RIGHT INTO COMMISSIONER STREET, TURN LEFT INTO MAIN REEF ROAD, TURN LEFT INTO DUNSWART TAXI RANK DROP OFF AND LOAD AND RETURN BACK SAME ROUTE TO TSAKANE MAIN TAXI RANK.
- 7.1.1.2 BRAKPAN STATION TAXI RANK (Origin), JOHANNESBURG WANDERES MAIN RANK (Destination) -GPEMM(GBTA)0821(1001ZV1001M410056533)FROM BRAKPAN STATION TAXI RANK LOAD, TURN LEFT INTO STATION, TURN LEFT INTO VOORTREKKER ROAD, TURN LEFT INTO VAN DER WALT STREET, TURN RIGHT INTO HENDRICK PORGIETER, PROCEED STRSAIGHT AND JOIN ATHLONE ROAD, PROCEED STRAIGHT AND TURN LEFT INTO HEIDELBURG ROAD, ON RAMP INTO N17, TURN RIGHT INTO WEMMER PAN ROAD, PROCEED STRAIGHT INTO ROSETTEN ROAD DROP OFF ALONG THE ROUTE, PROCED STRAIGHT AND JOIN VON WEILLEIGH DROP OFF, PROCED STRAIGHT AND JOIN KLEIN STREET DROP OFF, PROCEED STRAIGHT INTO WANDERERS STREET TAXI RANK DROP OFF AND LOAD AND RETURN BACK SAME ROUTE TO BRAKPAN STATION TAXI RANK.
- 7.1.1.2 TSAKANE MAIN TAXI RANK (Origin), GERMISTON STATION MAIN TAXI RANK (Destination) -GPEMM(GBTA)0822(1001ZZ1001N300056534)FROM TSAKANE MAIN TAXOI RANK LOAD, TURN LEFT INTO VLAKFONTEIN ROAD, TURN RIGHT INTO 12TH ROAD, TURN LEFT INTO ERGO ROAD, TURN LEFT INTO N17, OFF RAMP AND TURN RIGHT INTO OSBORN ROAD, TURN RIGHT OINTO ELSBURG ROAD, TURN RIGHT INTO DUNKIRK ROAD, TURN LEFT INTO RAILWAY STREET DROP OFF, TURN LEFT INTO PLANTATION ROAD, PROCEED STRAIGHT INTO GERMISTON STATION TAXI RANK AND RETURN BACK SAME ROUTE TO TSAKANE MAIN TAXI RANK.

- 7.1.1.2 TSAKANE MAIN TAXI RANK (Origin), GERMISTON STATION MAIN TAXI RANK (Destination) -GPEMM(GBTA)0822A1(1001ZZ1001N300056535)FROM TSAKANE MAIN TAXI RANK LOAD, TURN LEFT INTO VLAKFONTEIN ROAD, TURN RIGHT INTO 12TH ROAD, TURN LEFT INTO ERGO ROAD, TURN LEFT INTO SPRINGS ROAD, TURN RIGHT INTO HEIDELBERG ROAD, TURN LEFT INTO AIRPORT ROAD, PROCEED STRAIGHT AND JOIN JUBILEE ROAD, TURN LEFT INTO LEEWPOORT ROAD DROP OFF, PROCEED STRAIGHT AND TURN LEFT INTO M46 WEST, TURN RIGHT INTO RAILWAY STREET DROP OFF, TURN RIGHT INTO PLANTATION STREET PROCEED STRAIGHT INTO GERMISTON STATION TAXI RANK AND RETURN BACK SAME ROUTE TO TSAKANE MAIN TAXI RANK.,
- 7.1.1.2 TSAKANE MAIN TAXI RANK (Origin), EDENVALE TAXI RANK (Destination) -GPEMM(GBTA)0823(1001ZZ1001NK00056536)FROM TSAKANE MAIN TAXI RANK LOAD, TURN LEFT INTO VLAKFONTEIN ROAD, TURN RIGHT INTO 12TH ROAD, TURN LEFT INTO ERGO ROAD, TURN LEFT INTO SPRINGS ROAD, TURN RIGHT INTO R23 HEIDELBERG, TURN LEFT INTO N12, OFF RAMP INTO EDENVALE, ROAD, TURN RIGHT INTO VAN HENDRICK STREET, TURN RIGHT INTO 2ND AVENUE, TURN LEFT INTO VOORTREKKER ROAD, TURN RIGHT INTO HENDRICK POTGIETER STREET, PROCEED STRAIGHT TO EDENVALE WEST ROAD, TURN RIGHT INTO EDENVALE MAIN TAXI RANK DROP OFF AND LOAD AND RETURN BACK SAME ROUTE TO TSAKANE MAIN TAXI RANK.
- 7.1.1.2 CARNIVAL CITY TAXI RANK (Origin), BENONI STATION TAXI RANK (Destination) -GPEMM(GBTA)0826(1001ZX1000P100056538)FROM CARNIVAL CITY TAXI RANK LOAD, TURN LEFT INTO R554, TURN LEFT INTO R23,(RANGE VIEW ROAD), TURN LEFT INTO LANCASTER STREET, TURN RIGHT INTO DAGENHAM STREET, TURN RIGHT INTO LUTON ROAD INTO BENONI STATION TAXI RANK DROP OFF AND LOAD AND RETURN BACK SAME ROUTE TO CARNIVAL CITY TAXI RANK.
- 7.1.1.2 BRAKPAN STATION TAXI RANK (Origin), BENONI STATION TAXI RANK (Destination) -GPEMM(GBTA)0827(1001ZV1000P100056539)FROM BRAKPAN STATION TAXI RANK LOAD, TURN LEFT INTO STATION ROAD, TURN LEFT INTO M56, TURN RIGHT INTO R23, TURN LEFT INTO LANCASTER ROAD, TURN RIGHT INTO DAGENHAM STREET, TURN RIGHT INTO BOLTON, TURN RIGHT INTO LUTON STREET, PROCEED STRAIGHT INTO BENONI STATION TAXI RANK DROP OFF AND LOAD AND RETURN BACK SAME ROUTE TO BRAKPAN STATION TAXI RANK.
- 7.1.1.2 BRAKPAN STATION TAXI RANK (Origin), BENONI STATION TAXI RANK (Destination) -GPEMM(GBTA)0827A1(1001ZV1000P100056540)FROM BRAKPAN STATION TAXI RANK LOAD, TURN LEFT INTO STATION ROAD, TURN RIGHT INTO VOORTREKKER STREET, TURN LEFT INTO PRINCE GEORGE AVENUE, PROCEED STRAIGHT AND JOIN MAIN REEF ROAD, TURN LEFT INTO AMPHILL ROAD DROP OFF, TURN LEFT INTO LIVERPOOL STREET, TURN RIGHT INTO LUTON ROAD, INTO BENONI TAXI RANK DROP OFF AND LOAD AND RETURN BACK SAME ROUTE TO BRAKPAN STATION TAXI RANK.
- 7.1.1.2 TSAKANE MAIN TAXI RANK (Origin), DAVEYTON MAIN TAXI RANK (Destination) -GPEMM(GBTA)0828(1001ZZ1001K000056541)FROM TSAKANE MAIN TAXI RANK LOAD, TURN LEFT INTO VLAKFONTEIN ROAD, TURN RIGHT INTO 12TH ROAD, TURN RIGHT INTO KWATHEMA ROAD, TURN RIGHT INTO SPRINGS WEST ROAD, TURN LEFT INTO PRINCE GEORGE, TURN LEFT INTO PRINCE GEORGE AVENUE, PROCEED STRAIGHT INTO M545, TURN RIGHT INTO HERALD STREET, TURN LEFT INTO ESSELEN STREET, TURN LEFT INTO DAVEYTON CIVIC TAXI RANK DROP OFF AND LOAD AND RETURN BACK SAME ROUTE TO TSAKANE MAIN TAXI RANK.
- 7.1.1.2 TSAKANE MAIN TAXI RANK (Origin), DAVEYTON CENTRAL TAXI RANK (Destination) -GPEMM(GBTA)0829(1001ZZ1001JU00056542)FROM TSAKANE PHOLOSONG TAXI RANK LOAD, TURN RIGHT INTO NDABA STREET, TURN RIGHT INTO 12TH ROAD, TURN LEFT INTO GELUKSDAL ROAD, TURN LETF INTO RHEUMANELLA CRESENT, PROCEED STRAIGHT INTO UITTOG AVENUE, TURN LEFTINTO GELUKSDAL ROAD, TURN RIGHT INTO HEIDELBURG ROAD, TURN RIGHT INTO MODDER ROAD, TURN LEFT INTO MAIN REEF ROAD, PROCEED STRAIGHT INTO EISELLEN STREET, PROCEED STRAIGHT INTO DAVEYTON CIVIC RANK DROP OFF AND LOAD AND RETURN BACK SAME ROUTE TO TSAKANE PHOLOSONG TAXI RANK.
- 7.1.1.2 BRAKPAN STATION TAXI RANK (Origin), Duduza (Duduza) (Destination) -GPEMM(GBTA)0830(1001ZV1000OA00056543)FROM BRAKPAN STATION TAXI RANK LOAD, TURN RIGHT INTO STATION ROAD, TURN RIGHT INTO STOFFBERG ROAD, PROCEED STRAIGHTAND TURTN LEFT INTO GOODS ROAD, TURN LEFT INTO LEMMER ROAD, TURN RIGHT ERGO ROAD, TURN RIGHT INTO 12TH ROAD, TURN LEFT INTO VLAKFONTEIN ROAD, TURN RIGHT INTO SONNERSTRAL ROAD, TURN LEFT INTO NDUDULA STREET DROP OFF, TURN LEFT INTO NALA STREET DROP OFF, TURN RIGHT INTO LEKOPE STREET DROP OFF, PROCEED STRAIGHT INTO JACOBS STREET DROP OFF AND RETURN BACK SAME ROUTE TO BRAKPAN STATION TAXI RANK.
- 7.1.1.3 BRAKPAN STATION TAXI RANK (Origin), BENONI MARKET TAXI RANK (Destination) -GPEMM(GBTA)0831(1001ZV1001K200056545)FROMB RAKPAN STATION TAXI RANK LOAD,TURN LEFT INTO STATION ROAD,TURN RIGHT INTO VOORTREKKER STREET, PROCEED STRAIGHT AND TURN LEFT PRINCE

GEORGE, PROCEED STRAIGHT AND JOIN MAIN REEF ROAD, PROCEED STRAIGHT INOT NEW MODDER ROAD, TURN LEFT INTO AMPTHILL AVENUE, TURN LEFT INTO KIMBLETON AVENUE, PROCEED STRAIGHT AND JOIN LIVERPOOL ROAD, TURN RIGHT INTO LUTON, INTO BENONI MARKET TAXI RANK DROP OFF AND LOAD AND RETURN BACK SAME ROUTE TO BRAKPAN STATION TAXI RANK.

- 7.1.1.3 BRAKPAN STATION TAXI RANK (Origin), DAVEYTON CENTRAL TAXI RANK (Destination) -GPEMM(GBTA)0832(1001ZV1001JU00056546)FROM BRAKPAN STATION TAXI RANK LOAD, TURN LEFT INTO STATION ROAD, TURN RIGHT INTO VOORTREKKER STREET, TURN RIGHT INTO HOSPITAL STREET, TURN RIGHT INTO MAINREEF ROAD, TURN LEFT INTO KINGSWAY STREET, TURN RIGHT INTO HERALD STREET, PROCEED STRAIGGHT AND TURN LEFT INTO ESSELEN TURN LEFT INTO DAVEYTON CIVIC TAXI RANK DROP OFF AND LOAD AND RETURN BACK SAME ROUTE TO BRAKPAN STATION TAXI RANK.
- 7.1.1.3 TSAKANE MAIN TAXI RANK (Origin), KEMPTON PARK STATION TAXI RANK (Destination) -GPEMM(GBTA)0833(1001ZZ1001K600056547)FROM TSAKANE MAIN TAXI RANK LOAD, TURN LEFT INTO VLAKFONTEIN ROAD, TURN RIGHT INTO 12TH ROAD, TURN LEFT INTO ERGO ROAD, TURN LEFT INTO SPRINGS ROAD, TURN RIGHT INTO M45, TURN RIGHT INTO R23, PROCEED STRAIGHT INTO O.RELLY MERRY STREET, TURN RIGHT INTO GREAT NORTH STREET, PROCEED STRAIGHT INTO NORTH ROAD, PROCEED STRAIGHT AND JOIN PRETORIA ROAD, PROCEED STRAIGHT INTO V.R SWART DROP OFF, PROCEED STRAIGHT AND JOIN ZUURFONTEIN ROAD, PROCEED STRAIGHT INTO KRMPTON PARK STATION TAXI RANK DROP OFF AND LOAD AND RETURN BACK SAME ROUTE TO TSAKANE MAIN TAXI RANK.
- 7.1.1.3 Geluksdal (Geluksdal Rank) (Origin), SPRINGS STATION MAIN TAXI RANK (Destination) -GPEMM(GBTA)0834(10000E1001K900056548)FROM GELUKSDAL TEMPORARY ALLOCATED TAXI RANK LOAD,TURN LEFT INTO GELUKSDAL ROAD, TURN LEFT INTO 12TH ROAD,TURN RIGHT INTO KWA-THEMA ROAD, TURN RIGHT INTO SPRINGS WEST ROAD,TURN LEFT INTO 2ND STREET,TURN LEFT INTO 2ND AVENUE,TURN RIGHT INTO 1ST STREET,TURN LEFT INTO SPRING STATION TAXI RANK DROP OFF AND LOAD AND RETURN BACK SAME ROUTE TO GELUKSDAL TEMPORARY ALLOCATED TAXI RANK.
- 7.1.1.3 TSAKANE MAIN TAXI RANK (Origin), BRAKPAN STATION TAXI RANK (Destination) -GPEMM(GBTA)0835(1001ZZ1001ZV00056549)FROM TSAKANE TOWNSHIP LOAD, PROCEED STRAIGHT AND JOIN GELUKSDAL ROAD DROP OFF AND LOAD, TURN RIGHT INTO HEIDELBURG ROAD DROP OFF AND LOAD, PROCEED STRAIGHT INTO DALPARK EXTENSION 1 DROP OFF AND LOAD, PROCEED STRAIGHT INTO MINNERBRON, PROCEED STRAIGHT INTO DALPARK EXTENSION 6 DROP OFF AND LOAD, PROCEED STRAIGHT INTO LACHVILLE DROP OFF AND LOAD, PROCEED STRAIGHT INTO BRENDHEST DROP OFF AND LOAD, PROCEED STRAIGHT INTO STATE MINES DROP OFF AND LOAD, AND RETURN BACK SAME ROUTE TO TSAKANE TOWNSHIP.
- 7.1.1.3 TSAKANE MAIN TAXI RANK (Origin), ALBERTON PADSTOW TAXI RANK (Destination) -GPEMM(GBTA)0836(1001ZZ1001OP00056550)FROM TSAKANE TOWNSHIP LOAD,TURN LEFT INTO ZULU STREET,PROCEED STRAIGHT AND JOIN 12TH ROAD,TURN LEFT INTO GELUKSDAL ROAD,TURN RIGHT INTO HEIDELBURG ROAD,TURN LEFT INTO ELSBURG ROAD R554,TURN LEFT INTO HEIDELBURG ROAD,TURN RIGHT INTO PADSTON STREET, TURN LEFT INTO PADSTONE TAXI RANK DROP OFF AND LOAD AND RETURN BACK SAME ROUTE TO TSAKANE TOWNSHIP.
- 7.1.1.3 CARNIVAL CITY TAXI RANK (Origin), ALBERTON PADSTOW TAXI RANK (Destination) -GPEMM(GBTA)0837(1001ZX1001OP00056551)FROM CARNIVAL CITY CASINO TAXI RANK, TURN RIGHT INTO R554, TURN LEFT INTO HEIDELBURG ROAD, TURN RIGHT INTO PADSTONE STREET, TU RN LEFT INTO PADSTON TAXI RANK DROP OFF AND LOAD AND RETURN BACK SAME ROUTE TO TSAKANE TOWNSHIP.
- 7.1.1.3 BRAKPAN STATION TAXI RANK (Origin), SPRINGS STATION MAIN TAXI RANK (Destination) -GPEMM(GBTA)0824(1001ZV1001K900056537)FROM BRAKPAN STATION TAXI RANK LOAD TURN LEFT INTO STATION ROAD, TURN LEFT INTO STOFFBERG AVENUE, TURN RIGHT INTO PRINCE GEORGE AVENUE, TURN LEFT INTO MAIN REEF ROAD, TURN LEFT INTO 1ST STREET DROP OFF, TURN LEFT INTO SPRINGS STATION TAXI RANK DROP OFF AN DLOAD AND RETURN BACK SAME ROUTE TO BRAKPAN STATION TAXI RANK.

5) 1 x 13 (Seating)

3) PO BOX 20797, SPRUITVIEW, KATLEHONG, 1425

KATLEHONG PEOPLES TAXI ASSOCIATION

Gazette Number: INCR/DECR 039 (21 Jun 2012)

- 1) AOGPGP0111539 2) BB NDIMA 5808185819084
- 4) LGPGP0156207 Replacement of Vehicle
- 6)
- 7.1.) Proposed List of Routes
- 7.1.1.) Minibus taxi-type service
- 7.1.1.1. KATLEHONG KAPTA TAXI RANK (Origin), R543 (Piet Retief) (Destination) -

GPEMM(KAPTA)1324(1001OF1001N300137283)FROM NATALSPRUIT TAXI RANK INTO KGOTSO STREET JOIN BLACK REEF ROAD, TURN RIGHT INTO DEKEMA ROAD, TURN LEFT INTO OSBORN ROAD, TURN RIGHT INTO SOUTH RAND FREEWAY N17 EAST PROCEED STRAIGHT TO LEANDRA, KINROSS, TRICHARD, BETHAL, ERMELO, TURN RIGHT INTO N2, SHEEPMOOR, PUANBULT, DRIEFONTEIN, ISWEPE DROP AND LOAD, TO PIET RETIEF DROP AND LOAD, TURN LEFT INTO R543 TO MAHAMBA BOARDER INTO A TEMPORALY ALLOCATED RANK AND RETURN THE SAME ROUE COME BACK SAME ROUTE.

- 7.1.1.2. Katlehong & Tokoza (Germiston) (Origin), ALBERTON DU PLESSIS TAXI RANK (Destination) -GPEMM(KAPTA)1306(1205B01001OQ00137288)FROM CORNER VERNUS AND MERCURY STREET TEMPORARY ALLOCATED TAXI RANK(KATLEHONG SOUTH) LOAD,TURN LEFT INTO MERCURY STREET,PROCEED STRAIGHT INTO BRICKFIELD STREET DROP OFF AND LOAD,PROCEED STRAIGHT INTO LEONDALE ROAD,TURN LEFT INTO N3 NORTH,OFF RAMP INTO GRAY AVENUE,TURN LEFT INTO KRITZINGER ROAD,TURN LEFT INTO PIETER UYS STREET,TURN RIGHT INTO DU PLESSIS STREET,INTO ALBERTON DU PLESSIS TAXI RANK DROP OFF AND LOAD AND RETURN BACK SAME ROUTE TO CORNER VERNUS AND MERCURY STREET TEMPORARY ALLOCATED TAXI RANK(KATLEHONG SOUTH)
- 7.1.1.3. GERMISTON STATION MAIN TAXI RANK (Origin), Spruitview (Germiston) (Destination) -GPEMM(KAPTA)1305(1001N31205C300137292)FROM GERMISTON PARK RANK LOAD AND PROCEED TO JACK STREET, KAHAN ROAD INTO M2, TURN LEFT INTO N3 SOUTH, TURN LEFT INTO LEONDALE ROAD TO PHUMULA DROP AND LOAD AT A TEMPORALY ALLOCATED RANK AND COME BACK WITH SAME ROAD TO SPRUITVIEW JOIN BRIECKFIELD ROAD, TURN RIGHT INTO O.P.J.SILUMA STREET, RIGHT INTO O.A.D. MAGAGULA CRESENT, U-TURNAND PROCEED WITH MAGAGULA, TURN LEFT INTO MOAGI STREET INTO SPRUITVIEW RETURN TO SPRUITVIEW SHOPPING CENTRE TAXI RANK DROP AND LOAD AND RETURN BACK SAME ROUTE TO GEMISTON PARK TAXI RANK.
- 7.1.1.4. JOUBERT (Germiston) (Origin), Eastrand Station (Commissioner Street) (Destination) -GPEMM(Kapta)1308(134ZOK1000BU00137305)FROM GERMISTON JOUBERT STREET TEMPORARY ALLOCATED TAXI RANK LOAD, TURN RIGHT INTO PARK ROAD, TURN LEFT INTO VICTORIA STREET AND PROCEED TO ELSBURG ROAD, TURN LEFT INTO VOORTREKKER ROAD, TURN LEFT INTO BRUG STREET PROCEED TO BOKSBURG ROAD, ENTER RAMAPHOSA STREET DROP OFF, TURN LEFT INTO ST. ANTHONY'S STREET, TURN LEFT INTO LEON FERREIRA TO EAST RAND STATION DROP OFF AND LOAD AND RETURN BACK SAME ROUTE TO GERMISTON JOUBERT STREET TEMPORARY ALLOCATED TAXI RANK.
- 7.1.1.5. GERMISTON STATION MAIN TAXI RANK (Origin), THITENG TAXI RANK (Destination) -GPEMM(KAPTA)1323(1001N31001SD00137312)FROM GERMISTON STATION TAXI RANK INTO PLANTATION STREET,TURN RIGHT INTO RAND ROAD, TURN LEFT INTO PARK ROAD JOIN JACK STREET,TURN RIGHT INTO MEYER STREET PROCEED STRAIGHT JOIN JOHAN RISSIK ROAD, TURN LEFT INTO SHAMROCK ROAD, TURN LEFT INTO CHURCHILL STREET JOIN MAIN STREET, TURN RIGHT INTO MAIN STREET JOIN GERMISTON/ EDENVALE STREET, TURN RIGHT INTO HERMAN STREET, TURN LEFT INTO SHALTON STREET, TURN RIGHT INTO SANDVALE JOIN BRABAZON ROAD, TURN LEFT TO ISANDO ROAD INTO ZUURFONTEIN ROAD PROCEED STRAIHGT TO TEMBISA SANGWENI TAXI AND RETURN.
- 7.1.1.6. GERMISTON STATION MAIN TAXI RANK (Origin), Rondebult (Germiston) (Destination) -GPEMM(KAPTA)1310(1001N31205CT00137316)FROM GERMISTON STATION TAXI RANK LOAD, TURN LEFT INTO RAILWAY STREET, TURN RIGHT IMNO LINTON JONES STREET, TURN LEFT INTO VICTORIA ROAD, PROCEED STRAIGHT INTO ELSBURG ROAD DROP OFF AND LOAD, TURN LEFT INTO VOORTREKKER ROAD DROP OFF AND LOAD, TURN LEFT INTO DRUG STREET DROP OFF AND LOAD, TURN RIGHT INTO HEIDELBURG ROAD DROP OFF AND LOAD, PROCEED STRAIGHT INTO VEGIELAND DROP OFF AND LOAD, TURN RIGHT INTO SOUTH BOUNDARY, TURN LEFT INTO KAOKAO STREET, PROCEED STRAIGHT AND CROSS A LEVEL CROSSING INTO RONDEBULT TEMPORARY ALLOCATED TAXI RANK DROP OFF AND LOAD AND RETURN BACK SAME ROUTE TO GERMISTON STATION TAXI RANK.
- 7.1.1.7. GERMISTON STATION MAIN TAXI RANK (Origin), Rondebult (Germiston) (Destination) -GPEMM(KAPTA)1310A1(1001N31205CT00137320)FROM GERMISTON STATION TAXI RANK LOAD, TURN LEFT INTO RAILWAY STREET, TURN RIGHT INTO LINTON JONES STREET, TURN LEFT INTO VICTORIA ROAD PROCEED STRAIGHT INTO ELSBURG ROAD DROP OFF AND LOAD, TURN LEFT INTO VOORTREKKER ROAD DROP OFF AND LOAD, TURN LEFT INTO DRUG STREET DROP OFF AND LOAD, TURN RIGHT INTO HEIDELBURG ROAD DROP OFF AND LOAD, TURN LEFT INTO DRUG STREET DROP OFF AND LOAD, TURN LEFT INTO LEONDALE ROAD DROP OFF AND LOAD, TURN RIGHT INTO VAN DYK ROAD DROP OFF AND LOAD, TURN LEFT INTO PROCEED STRAIGHT INTO RONDEBULT, TURN LEFT INTO HEIDELBURG ROAD DROP OFF AND LOAD PROCEED STRAIGHT INTO RONDEBULT, TURN LET INTO GRAPEFRUIT STREET, PROCEED STRAIGHT INTO PHELINDABA STREET, TURN RIGHT INTO HIBISCUS STREET INTO RONDEBULT TEMPORARY ALLOCATED TAXI RANK DROP OFF AND LOAD, AND RETURN BACK SAME ROUTE TO GERMISTON STATION TAXI RANK.
- 7.1.1.8. GERMISTON STATION MAIN TAXI RANK (Origin), Palmridge (Germiston) (Destination) -

GPEMM(KAPTA)1318(1001N31205AW00137326)FROM GERMISTON STATION TAXI RANK, INTO PLANTATION STREET TURN RIGHT INTO RAND ROAD TURN LEFT INTO PARK ROAD JOIN JACK STREET, PROCEED STRAIGHT INTO KAHAN ROAD INTO M2 FREEWAY, TURN LEFT INTO N3 SOUTH JOIN M12 WEST, TURN LEFT INTO R26 TO VEREENIGING TURN LEFT INTO M7 ROAD.PROVINCIAL ROAD, TURN RIGHT INTO OLD RIETFONTEIN ROAD TURN RIGHT INTO PALMRIDGE ROAD TURN LEFT INTO CELTIS ROAD,TURN RIGHT INTO MQANDANE STREET AND TURN LEFT INTO A TEMPORALY ALLOCATED TAXI RANK AT EMAGANDAGANDENI.RETURN SAME ROUTE WITH PICK UP AND DROP OFFS BACK TO GERMISTON STATION TAXI RANK.

- 7.1.1.9. GERMISTON STATION MAIN TAXI RANK (Origin), Palmridge (Germiston) (Destination) -GPEMM(KAPTA)1318A1(1001N31205AW00137421)FROM GERMISTON STATION TAXI RANK, INTO PLANTATION STREET TURN RIGHT INTO RAND ROAD TURN LEFT INTO PARK ROAD JOIN JACK STREET, PROCEED STRAIGHT INTO KAHAN ROAD INTO M2 FREEWAY, TURN LEFT INTO N3 SOUTH JOIN N12 WEST, TURN LEFT INTO R26 TO VEREENIGING.TURN LEFT INTO M7 ROAD, TURN RIGHT INTO SONTONGA ROAD, TURN LEFT INTO CELTIS STREET, PROCEED STRAIGHT AND JOIN NAMHLANJE STREET, INTO SONWABO TEMPORARY ALLOCATED TAXI RANK.
- 7.1.1.1 GERMISTON STATION MAIN TAXI RANK (Origin), TSAKA TAXI RANK (Destination) -GPEMM(KAPTA)1321(1001N31001MP00137429)FROM GERMISTON TAXI RANK INTO PLANTATION ROAD, TURN RIGHT INTO RAND STREET,TURN LEFT INTO PARK ROAD JOIN JACK STREET, TURN RIGHT INTO MEYER STREET JOIN JOHAN RISSIK ROAD, TURN LEFT INTO SHAMROCK ROAD,TURN RIGHT INTO CHURCHILL ROAD JOIN MAIN ROAD, TURN RIGHT INTO GERMISTON ROAD, TURN RIGHT INTO HERMAN STREET R24 INDUSTRIAL AREA IN MEADOWDALE DROP AND LOAD, TURN LEFT INTO SHELTON AVENUE JOIN HARRIS ROAD, TURN RIGHT INTO VENDA ROAD, DROP OFF ALONG THE ROAD IN SEBENZA INDUSTRIES, TURN LEFT BUWBES STREET, TURN LEFT INTO TERRACE ROAD AND RIGHT INTO TSAKA TAXI RANK AND RETURN SAME ROUTE.
- 7.1.1.1 KATLEHONG KAPTA TAXI RANK (Origin), Nqutu Taxi Rank (Destination) -GPEMM(KAPTA)1325(1001OF2001A010137432)FROM KATLEHONG HOSPITAL TAXI RANK LOAD, INTO KGOTSO STREET JOIN BLACK REEF ROAD, TURN LEFT INTO HEIDELBERG ROAD PICK UP POINTS AT MORENA BRIDGE RETURN WITH SAME ROAD (HEIDELBERG ROAD) ONTO N3 SOUTH FREEWAY ROAD, TURN LEFT INTO R23 BALFOUR ROAD, GREYLINGSTAD, STANDERTON, VOLKSRUST, TURN RIGHT INTO N11, TURN LEFT R34 UTRECHT ROAD PROCEED TO BLOOD RIVER, THROUGH NTABEBOMVU DROP AT KWA-GRACE PROCEED TO NQUTU TAXI RANK RETURN LOADING.
- 7.1.1.1 KGOTSO TEMPORARY ALLOCATED TAXI RANK (KATLEHONG) (Origin), GERMISTON STATION MAIN TAXI RANK (Destination) GPEMM(KAPTA)1301A3(1351SE1001N300137441)FROM KGOTSO TEMPORARY ALLOCATED TAXI RANK LOAD, PROCEED STRAIGHT INTO MASAKHANE STREET DROP OFF AND LOAD, PROCEED STRAIGHT INTO BLACK REEF ROAD, PROCEED STRAIGHT INTO WITS RIFLES DRIVE DROP OFF AND LOAD, PROCEED STRAGHT INTO RUSSEL ROAD DROP OFF AND LOAD, PROCEED STRAIGHT INTO LAKE ROAD DROP OFF AND LOAD, PROCEED STRAIGHT INTO MEYER STREET DROP OFF AND LOAD, PROCEED STRAIGHT INTO MEYER STREET DROP OFF AND LOAD, TURN RIGHT INTO MEYER STREET DROP OFF AND LOAD, TURN RIGHT INTO PARK STREET DROP OFF AND LOAD, TURN RIGHT INTO RUSSEL ROAD DROP OFF AND LOAD, TURN RIGHT INTO PARK STREET DROP OFF AND LOAD, TURN RIGHT INTO ROAD DROP OFF INTO GERMISTON STATION TAXI RANK DROP OFF AND LOAD.

RETURN ROUTE: FROM THE TAXI RANK TURN RIGHT INTO PLANTATION ROAD, TURN RIGHT INTO RAND ROAD, TURN LEFT INTO PARK ROAD, TURN LEFT INTO VICTORIA STREET, TURN RIGHT INTO GEORGE STREET, TURN LEFT INTO JOUBERT STREET AND RETURN BACK SAME ROUTE TO NATALSPRUIT HOSPITAL TAXI RANK.

ALTERNATIVE RETURN ROUTE: FROM THE TAXI RANK TURN RIGHT INTO PLANTATION ROAD, TURN LEFT INTO RAILWAY STREET, TURN RIGHT INTO OOSTHUIZEN STREET OR LINTON JONES STREET, PROCEED STRAIGHT AND JOIN POWER STREET, TURN LEFT INTO JOUBERT STREET AND RETURN BACK SAME ROUTE TO NATALSPRUIT HOSPITAL TAXI RANK.

7.1.1.1 KGOTSO TEMPORARY ALLOCATED TAXI RANK (KATLEHONG) (Origin), GERMISTON STATION MAIN TAXI RANK (Destination) - GPEMM(KAPTA)1301A2(1352C11001N300137447)FROM KWESINI TEMPORARY ALLOCATED TAXI RANK LOAD, PROCEED STRAIGHT INTO MASAKHANE STREET DROP OFF AND LOAD, PROCEED STRAIGHT INTO BLACK REEF ROAD, PROCEED STRAIGHT INTO WITS RIFLES DRIVE DROP OFF AND LOAD, PROCEED STRAGHT INTO RUSSEL ROAD DROP OFF AND LOAD, PROCEED STRAIGHT INTO LAKE ROAD DROP OFF AND LOAD, PROCEED STRAIGHT INTO MASAKHANE STREET DROP OFF AND LOAD, PROCEED STRAGHT INTO RUSSEL ROAD DROP OFF AND LOAD, PROCEED STRAIGHT INTO LAKE ROAD DROP OFF AND LOAD, PROCEED STRAIGHT INTO MEYER STREET DROP OFF AND LOAD, TURN RIGHT INTO MEYER STREET DROP OFF AND LOAD, TURN RIGHT INTO PARK STREET DROP OFF AND LOAD, TURN RIGHT INTO RAILWAY STREET DROP OFF AND LOAD, TURN LEFT INTO PLANTATION ROAD DROP OFF INTO GERMISTON STATION TAXI RANK DROP OFF AND LOAD.

RETURN ROUTE: FROM THE TAXI RANK TURN RIGHT INTO PLANTATION ROAD, TURN RIGHT INTO RAND ROAD, TURN LEFT INTO PARK ROAD, TURN LEFT INTO VICTORIA STREET, TURN RIGHT INTO GEORGE STREET, TURN LEFT INTO JOUBERT STREET AND RETURN BACK SAME ROUTE TO NATALSPRUIT HOSPITAL TAXI RANK.

ALTERNATIVE RETURN ROUTE: FROM THE TAXI RANK TURN RIGHT INTO PLANTATION ROAD, TURN LEFT INTO RAILWAY STREET, TURN RIGHT INTO OOSTHUIZEN STREET OR LINTON JONES STREET, PROCEED STRAIGHT AND JOIN POWER STREET, TURN LEFT INTO JOUBERT STREET AND RETURN BACK SAME ROUTE TO NATALSPRUIT HOSPITAL TAXI RANK.

- 7.1.1.1 Katlehong & Tokoza (Germiston) (Origin), KATLEHONG KAPTA TAXI RANK (Destination) -GPEMM(KAPTA)1333(1205B01001OF00137453)FROM MAGAGULA HEIGHTS TAXI RANK INTO S. RINGANE STREET, TURN LEFT INTO M7(K146), TURN RIGHT INTO PALMRIDGE AVENUE THROUGH KWANELE TOWNSHIP, TURN LEFT INTO VENUS STREET, TURN RIGHT INTO KGOTSO STREET DROP/LOAD, TURN LEFT INTO NATALSPRUIT TAXI RANK DROP OFF AND LOAD AND RETURN BACK SAME ROUTE.
- 7.1.1.1 MOLELEKI EXTENTION 2 TEMPORARY ALLOCATED TAXI RANK (Origin), GERMISTON STATION MAIN TAXI RANK (Destination) - GPEMM(KAPTA)1303(1359QL1001N300137458)FROM MOLELEKI EXTENSION 2 TAXI RANK LOAD,TURN LEFT INTO KGOTSO STREET,TURN LEFT INTO MERCURY AND VERNUS STREET DROP OFF AND LOAD,PROCEED STRAIGHT INTO BIERMAN STREET,PROCEED STRAIGHT AND JOIN BRICKFIELD STREET DROP OFF AND LOAD, PROCEED STRAIGHT AND JOIN LEONDALE ROAD DROP OFF AND LOAD,PROCEED STRAIGHT AND JOIN OSBORN ROAD,PROCEED STRAIGHT ANDN JOIN WERBER ROAD DROP OFF AND LOAD, PROCEED STRAIGHT IN TO PRESIDENT STREET DROP OFF AND LOAD,TURN RIGHT INTO JACK STREET DROP OFF AND LOAD,PROCEED STRAIGHT AND JOIN PARK ROAD DROP OFF AND LOAD, TURN RIGHT INTO RAILWAY STREET,TURN LEFT INTO GERMISTON STATION TAXI RANK DROP OFF AND LOAD.

RETURN ROUTE: FROM THE TAXI RANK TURN RIGHT INTO PLANTATION ROAD, TURN LEFT INTO RAILWAY STREET, TURN RIGHT INTO LINTON JONES, TURN LEFT INTO WERBER STREET, TURN RIGHT INTO OSBORN STREET, PROCEED STRAIGHT AND JOIN LEONDALE ROAD, PROCEED STRAIGHT AND JOIN BRICKFIELD STREET, TURN RIGHT INTO VERNUS STREET, TURN LEFT INTO MAMPAI STREET INTO MOLELEKI EXTENSION 2 TEMPORARY ALLOCATED TAXI RANK.

7.1.1.1 MOLELEKI EXTENTION 2 TEMPORARY ALLOCATED TAXI RANK (Origin), GERMISTON STATION MAIN TAXI RANK (Destination) - GPEMM(KAPTA)1304(1359QL1001N300137461)FROM MOLELEKI EXTENTION 2 TAXI RANK LOAD,TURN LEFT INTO KGOTSO STREET,TURN LEFT INTO MERCURY AND VERNUS STREET DROP OFF AND LOAD,PROCEED STRAIGHT INTO BIERMAN STREET,PROCEED STRAIGHT AND JOIN BRICKFIELD STREET DROP OFF AND LOAD,PROCEED STRAIGHT AND JOIN LEONDALE ROAD DROP OFF AND LOAD,TURN LEFT INTO HEIDELBURG ROAD,TURN LEFT INTO NEDERVEEN ROAD,TURN RIGHT IN TO BLACK REEF ROAD DROP OFF LOAD,TURN RIGHT INTO DEKEMA ROAD DROP OFF AND LOAD,TURN LEFT INTO SHEFFIELD STREET DROP OFF AND LOAD,TURN LEFT INTO DEKEMA ROAD DROP OFF AND LOAD,TURN LEFT INTO SHEFFIELD STREET DROP OFF AND LOAD,TURN LEFT INTO GUTHRIE STREET,TURN RIGHT INTO DRUG STREET DROP OFF AND LOAD,TURN LEFT INTO VOORTREKKER STREET,TURN RIGHT INTO ELSBURG ROAD,PROCEED STRAIGHT INTO SIMON BEKKER STREET DROP OFF AND LOAD,TURN LEFT INTO COLINWADE STREET DROP OFF AND LOAD ALONG THE ROUTE,TURN LEFT INTO LINTON JONES ROAD DROP OFF AND LOAD,TURN LEFT INTO RAILWAY STREET INTO GERMISTON STATION TAXI RANK DROP OFF AND LOAD.

RETURN ROUTE: FROM THE TAXI RANK, TURN LEFT INTO RAILWAY STREET, TURN RIGHT INTO LINTON JONES, TURN RIGHT INTO COLLINWADE STREET, AND RETURN BACK SAME ROUTE TO MOLELEKI EXTENSION 2 TEMPORARY ALLOCATED TAXI RANK.

7.1.1.1 KATLEHONG KAPTA TAXI RANK (Origin), EDENVALE EASTLEIGH COMMUTERS TAXI RANK (Destination) -GPEMM(KAPTA)1314(1001OF1001MD00137463)FROM NATALSPRUIT HOSPITAL TAXI RANK LOAD, TURN LEFT INTO HOSPITAL STREET,TURN LEFT INTO KGOTSO STREET,PROCEED STRAIGHT INTO MASAKHANE STREET,PROCEED STRAIGHT INTO BLACK REEF ROAD,TURN LEFT INTO OLD HEIDELBURG ROAD,TURN RIGHT INTO N3 NORTH,PROCEED STRAIGHT AND OFF RAMP INTO VAN BUREN STREET,PROCEED STRAIGHT AND TURN LEFT INTO NORTH REEF ROAD DROP OFF AND LOAD,PROCEED STRAIGHT AND TURN LEFT INTO A.G.DE WITT STREET,PROCEED STRAIGHT INTO VAN RIEBEECK STREET DROP OFF AND LOAD,TURN RIGHT INTO 9TH STREET,TURN RIGHT INTO ANDRIES POT GIETER STREET DROP OFF AND LOAD,PROCEED STRAIGHT AND TURN LEFT INTO EDENVALE ROAD,INTO EDENVALE EATLEIGH COMMUTERS TAXI RANK DROP OFF AND LOAD.

RETURN ROUTE:FROM TAXI RANK,TURN LEFT INTO MAIN ROAD,TURN RIGHT INTO HORWOOD STREET,TURN LEFT INTO 9TH STREET,TURN RIGHT INTO R24,PROCEED STRAIGHT INTO N3,OFF RAMP INTO OLD HEIDELBURG ROAD,TURN RIGHT INTO BLACK REEF ROAD,PROCEED STRAIGHT AND JOIN MASAKHANE STREET,PROCEED STRAIGHT INTO KGOTSO STREET,INTO NATALSPRUIT HOSPITAL TAXI RANK.

7.1.1.1 Sunriseview (Germiston) (Origin), JOHANNESBURG METRO MALL TAXI RANK (Destination) -GPEMM(KAPTA)1313A2(1205CM1001RX10137471)FROM MOLELEKI EXTENSION 2 TEMPORARY ALLOCATED TAXI RANK(KATLEHONG SOUTH)LOAD, TURN LEFT INTO KGOTSO STREET, TURN LEFT INTO MERCURY STREET, DROP OFF AND LOAD AT CORNER VERNUS STREET, PROCEED STRAIGHT AND JOIN BRICKFIELD STREET, PROCEED STRAIGHT INTO LEONDALE ROAD, PROCEED STRAIGHT INTO M2 EAST, OFF RAMP INTO RISSIK STREET DROP OFF, TURN LEFT INTO JEPPE STREET, PROCEED STRAIGHT INTO SAUER STREET DROP OFF, TURN LEFT INTO PIM STREET, INTO BREE TAXI RANK DROP OFF AND LOAD.

RETURN ROUTE:FROM BREE TAXI RANK,PROCEED STRAIGHT INTO PIM STREET,TURN LEFT INTO WEST STREET,TURN LEFT INTO BREE STREET,PROCEED STRAIGHT AND TURN LEFT INTO END ,TURN RIGHT INTO ROCKEY STREET,TURN RIGHT INTO SIVE WRIGHT STREET,PROCEED STRAIGHT INTO M2 EAST AND RETURN BACK SAME ROUTE TO SONTONGA MALL TAXI RANK. (Once operated)

- 7.1.1.1 NATALSPRUIT HOSPITAL TAXI RANK IN KATLEHONG (Origin), DUDUZA BLUEGUM VIEW TEMPORARY ALLOCATED TAXI RANK (Destination) - GPEMM(KAPTA)1317(1001OF10010800137829)FROM NATALSPRUIT HOSPITAL TAXI RANK LOAD, TURN LEFT INTO HOSPITAL ROAD, AND TURN RIGHT INTO SONTONGA ROAD, TURN LEFT INTO THUTONG STREET, TURN LEFT INTO BIERMAN ROAD, PROCEED STRAIGHT AND JOIN SEFOLO STREET, AND PROCEED STRAIGHT AND RIGHT INTO MOKGAKO STREET, TURN LEFT INTO M.C. BOTHA STREET DROP OFF AND LOAD AT LESEDI SHOPPING CENTRE AND TURN RIGHT INTO BARRY MARAIS ROAD, TURN RIGHT INTO GOLD SPOT TEMPORARY ALLOCATED TAXI RANK DROP OFF AND LOAD, TURN LEFT INTO BARRY MARAIS ROAD, TURN RIGHT INTO R103 PROCEED STRAIGHT AND TURN RIGHT INTO DIANA ROAD, PROCEED AND TURN RIGHT INTO R550 ALBERTON ROAD, TURN LEFT INTO SONNERSTRAAL STREET,INTO DUDUZA BLUE GUM VIEW TEMPORARY ALLOCATED TAXI RANK DROP OFF AND LOAD AND RETURN BACK SAME ROUTE TO NATALSPRUIT HOSPITAL TAXI RANK.
- 7.1.1.2 KATLEHONG KAPTA TAXI RANK (Origin), SPRINGS MAIN TAXI RANK (Destination) -GPEMM(KAPTA)1312(1001OF1001OG00137832)FROM NATALSPRUIT HOSPITAL TAXI RANK LOAD, TURN INTO KGOTSO STREET PROCEED STRAIGHT INTO MASAKHANE STREET, PROCEED STRAIGHT INTO BLACK REEF ROAD,TURN LEFT INTO NEDERVEEN ROAD,TURN LEFT INTO HEIDELBERG ROAD,TURN LEFT INTO VAN DYK ROAD DROP OFF AND LOAD,PROCEED STRAIGHT INTO NORTH BOUNDARY ROAD DROP OFF AND LOAD,PROCEED STRAIGHT INTO BRAKPAN ROAD DROP OFF AND LOAD,PROCEED STRAIGHT INTO CARNIVAL CITY TAXI RANK DROP OFF AND LOAD,PROCEED STRAIGHT AND JOIN SPRINGS ROAD,TURN LEFT INTO INDUSTRIA STREET,TURN RIGHT INTO SOUTH MAIN REEF ROAD,TURN LEFT INTO 1ST STREET,INTO SPRINGS MAIN TAXI RANK DROP OFF AND LOAD AND RETURN BACK SAME ROUTE TO NATALSPRUIT HOSPITAL TAXI RANK.
- 7.1.1.2 KATLEHONG KAPTA TAXI RANK (Origin), MAJOLA TAXI RANK(KWA THEMA) (Destination) -GPEMM(KAPTA)1312A1(1001OF1000OL00137837)FROM NATALSPRUIT HOSPITAL TAXI RANK LOAD, TURN INTO KGOTSO STREET PROCEED STRAIGHT INTO MASAKHANE STREET, PROCEED STRAIGHT INTO BLACK REEF ROAD,TURN LEFT INTO NEDERVEEN ROAD,TURN LEFT INTO HEIDELBERG ROAD,TURN LEFT INTO VAN DYK ROAD DROP OFF AND LOAD,PROCEED STRAIGHT INTO NORTH BOUNDARY ROAD DROP OFF AND LOAD,PROCEED STRAIGHT INTO BRAKPAN ROAD DROP OFF AND LOAD,PROCEED STRAIGHT AND JOIN SPRINGS ROAD,TURN RIGHT INTO KWA THEMA ROAD,PROCEED STRAIGHT INTO MAJOLA TAXI RANK DROP OFF AND LOAD AND RETURN BACK SAME ROUTE TO NATALSPRUIT HOSPITAL TAXI RANK.
- 7.1.1.2 NATALSPRUIT HOSPITAL TAXI RANK IN KATLEHONG (Origin), MAIN REEF (Primrose) (Destination) -GPEMM(KAPTA)1311(10010F136FX700137842)FROM NATALSPRUIT HOSPITAL TAXI RANK LOAD, TURN LEFT INTO KGOTSO STREET, PROCEED STRAIGHT INTO MASAKHANE' STREET PROCEED STRAIGHT INTO BLACK REEF ROAD,PROCEED STRAIGHT INTO WITS RIFLES DRIVE,PROCEED STRAIGHT INTO RUSSEL ROAD,TURN LEFT INTO RAND AIRPORT ROAD DROP OFF AND LOAD,TURN RIGHT INTO POWER STREET DROP OFF AND LOAD,TURN LEFT INTO LAKE ROAD DROP OFF AND LOAD,PROCEED STRAIGHT INTO REFINERY ROAD,TURN LEFT INTO BARLOW STREET,DROP OFF AND LOAD,PROCEED STRAIGHT INTO NASMITH AVENUE DROP OFF AND LOAD,PROCEED STRAIGHT INTO JUPITER STREET, TURN RIGHT INTO LOWER GERMISTON ROAD DROP OFF AND LOAD,TURN LEFT INTO MAIN REEF ROAD DROP OFF AND LOAD,TURN RIGHT INTO CLEVELAND ROAD DRO OFF ADN LOAD,TURN RIGHT INTO JULES STREET,PROCEED STRAIGHT INTO GELDENHUIS ROAD,PROCEED STRAIGHT INTO CYDONIA ROAD DROP OFF AND LOAD,RETURN BACK SAME ROUTE UNTIL MAIN REEF ROAD TEMPORARY ALLOCATED TAXI RANK DROP OFF AND LOAD AND RETURN BACK SAME ROUTE TO NATALSPSRUIT HOSPITAL TAXI RANK.
- 7.1.1.2 NATALSPRUIT HOSPITAL TAXI RANK IN KATLEHONG (Origin), ZONE 4 KATLEHONG GARDENS (Destination) -GPEMM(KAPTA)1328A5(1001OF134ZYQ00137848)FROM NATALSPRUIT HOSPITAL TAXI RANK LOAD TURN LEFT INTO HOSPITAL STREET, TURN RIGHT INTO MPHIKE STREET THROUGH THE FOLLOWING SECTIONS; HLAHATSI, PHAKE, TSOLO, AROUND KATLEHONG HIGH SCHOOL CIRCLE, DROP AND LOAD, HLONGWANE, MOSELIKI,NDLANZI, MOKOENA. MONISI, RAMOKONOPI WEST, POLICE STATION DROP LOAD, DIKOLE, SILUMAVIEW AND KATLEHONG GARDENS INTO A TEMPORALY ALLOCATED RANK AND RETURN THE SAME ROUTE.

- 7.1.1.2 NATALSPRUIT HOSPITAL TAXI RANK IN KATLEHONG (Origin), ELANDSFONTEIN STATION TAXI RANK (Destination) - GPEMM(KAPTA)1316(10010F1000IP00137856)FROM NATALSPRUIT HOSPITAL TAXI RANK LOAD, IO KGOTSO STREET, BLACK REEF ROAD, PROCEED THROUGH DINWIDDLE INTO WITS RIFLES DRIVE INTO RUSSEL ROAD INTO LAKE ROAD, PROCEED INTO JOUBERT STREET, TURN LEFT AT PRESIDENT STREET, TURN LEFT INTO JOHAN RISSIK ROAD DROP AND LOAD, JOIN MAY DEE STREET, JOIN SHAMROCK TURN RIGHT INTO PRETORIA ROAD JOIN KRAFT STREET AND TURN LEFRT INTO ELANDSFONTEIN TAXI RANK DROP AND LOAD RETURN THE SAME ROUTE.
- 7.1.1.2 KATLEHONG KAPTA TAXI RANK (Origin), EAST RAND STATION TAXI RANK (Destination) -GPEMM(KAPTA)1319(1001OF10010100137858)FROM NATALSPRUIT HOSPITAL TAXI RANK LOAD, JOIN KGOTSO STREET, JOIN MASAKHANE STREET, PROCEED WITH BLACK REEF ROAD, TURN RIGHT INTO DEKEMA ROAD, JOIN SAREL HATTING DROP AND LOAD, TURN LEFT INTO HIEDELBERG ROAD, TURN LEFT INTO BOKSBURG ROAD, TURN RIGHT INRO BUTCH JANTJIES STREET DROP AND LOAD, TURN LEFT INTO ELSBURG STREET, TURN LEFT INTO LEON FERREIRA STREET AND TURN LEFT INTO EAST RAND TAXI RANK AND RETURN THE SAME ROUTE.
- 7.1.1.2 NATALSPRUIT HOSPITAL TAXI RANK IN KATLEHONG (Origin), PALMRIDGE TEMPORARY ALLOCATED TAXI RANK (Destination) - GPEMM(KAPTA)1328A4(1001OF10009X00137862)FROM NATALSPRUIT HOSPITAL TAXI RANK LOAD, TURN LEFT INTO HOSPITAL STREET, TURN RIGHT INTO KGOTSO STREET DROP AND LOAD THROUGH THE FOLLOWING SECTIONS THWALA, NCALA, MAVIMBELA, RADEBE, MNGADI AND BUYAFUTHI HOSTEL, TURN LEFT INTO VENUS STREET, TURN RIGHT INTO MASAKHANE ROAD, JOIN PALMRIDGE ROAD, TURN RIGHT INTO CELTIS STREET AND TURN RIGHT INTO PALMRIDGE TAXI RANK DROP AND LOAD AND RETURN THE SAME ROUTE.
- 7.1.1.2 NATALSPRUIT HOSPITAL TAXI RANK IN KATLEHONG (Origin), GERMISTON STATION MAIN TAXI RANK (Destination) - GPEMM(KAPTA)1301(1001OF1001N300137880)FROM NATALSPRUIT HOSPITAL TAXI RANK LOAD, TURN LEFT INTO HOSPITAL STREET,TURN LEFT INTO KGOTSO STREET DROP OFF AND LOAD,PROCEED STRAIGHT INTO MASAKHANE STREET DROP OFF AND LOAD,PROCEED STRAIGHT INTO BLACK REEF ROAD, PROCEED STRAIGHT INTO WITS RIFLES DRIVE DROP OFF AND LOAD,PROCEED STRAIGHT INTO RUSSEL ROAD DROP OFF AND LOAD,PROCEED STRAIGHT INTO RUSSEL STRAIGHT INTO JOUBERT STREET DROP OFF AND LOAD,TURN LEFT INTO MEYER STREET DROP OFF AND LOAD,TURN RIGHT INTO JACK STREET DROP OFF AND LOAD,TURN RIGHT INTO MEYER STREET DROP OFF AND LOAD,TURN LEFT INTO PLANTATION ROAD DROP OFF INTO GERMISTON STATION TAXI RANK DROP OFF AND LOAD.

RETURN ROUTE: FROM THE TAXI RANK TURN RIGHT INTO PLANTATION ROAD, TURN RIGHT INTO RAND ROAD, TURN LEFT INTO PARK ROAD, TURN LEFT INTO VICTORIA STREET, TURN RIGHT INTO GEORGE STREET, TURN LEFT INTO JOUBERT STREET AND RETURN BACK SAME ROUTE TO NATALSPRUIT HOSPITAL TAXI RANK.

ALTERNATIVE RETURN ROUTE: FROM THE TAXI RANK TURN RIGHT INTO PLANTATION ROAD, TURN LEFT INTO RAILWAY STREET, TURN RIGHT INTO OOSTHUIZEN STREET OR LINTON JONES STREET, PROCEED STRAIGHT AND JOIN POWER STREET, TURN LEFT INTO JOUBERT STREET AND RETURN BACK SAME ROUTE TO NATALSPRUIT HOSPITAL TAXI RANK.

- 7.1.1.2 NATALSPRUIT HOSPITAL TAXI RANK IN KATLEHONG (Origin), ZONE 7 / SILUMA TEMP. ALLOCATED TAXI RANK (Destination) - GPEMM(KAPTA)1328A6(1001OF134ZRN00137889)FROM NATALSPRUIT HOSPITAL TAXI RANK LOAD, TURN LEFT INTO HOSPITAL STREET, TURN RIGHT INTO SONTONGA ROAD DROP LOAD THROUGH THE FOLLOWING SECTIONS; MOTSAMAI, MOPEDI, PHAKE, PHOKO, PHADIMA, MOSELIKI, MOFOKENG, MOKOENA, MONISE, RAMOKOPI EAST, RAMOKONOPI WEST, DIKOLE, MOLELEKI, AP KHUMALO, SILUMA, KATLEHONG GARDENS, DROP AND LOAD INTO A TEMPORARY ALLOCATED TAXI RANK AND RETURN SAME ROUTE.
- 7.1.1.2 ZONKIZIZWE EXTENTION 2 (SUNRISE) TEMPORARY ALLOCATED TAXI RANK (Origin), GERMISTON STATION MAIN TAXI RANK (Destination) - GPEMM(KAPTA)1304A1(1000B31001N300138073)FROM ZONKIZIZWE EXTENSION 2(SUNRISE) TEMPORARY ALLOCATED TAXI RANK LOAD,PROCEED STRAIGHT INTO KHOTSO STREET,TURN RIGHT INTO MERCURY STREET AND VERNUS STREET DROP OFF AND LOAD,PROCEED STRAIGHT INTO BIERMAN STREET,PROCEED STRAIGHT AND JOIN BRICKFIELD STREET DROP OFF AND LOAD,PROCEED STRAIGHT AND JOIN LEONDALE ROAD DROP OFF AND LOAD,TURN LEFT INTO HEIDELBURG ROAD,TURN LEFT INTO NEDERVEEN ROAD,TURN RIGHT IN TO BLACK REEF ROAD DROP OFF LOAD,TURN RIGHT INTO DEKEMA ROAD DROP OFF AND LOAD,TURN LEFT INTO SHEFFIELD STREET DROP OFF AND LOAD,TURN LEFT INTO GUTHRIE STREET,TURN RIGHT INTO DRUG STREET DROP OFF AND LOAD,TURN LEFT INTO VOORTREKKER STREET,TURN RIGHT INTO ELSBURG ROAD,PROCEED STRAIGHT INTO SIMON BEKKER STREET DROP OFF AND LOAD,TURN LEFT INTO COLINWADE STREET DROP OFF AND LOAD ALONG THE ROUTE,TURN LEFT INTO LINTON JONES ROAD DROP OFF AND LOAD,TURN LEFT INTO MINTON JONES ROAD DROP OFF AND LOAD,TURN LEFT INTO STREET,TURN RIGHT INTO COLINWADE STREET DROP OFF AND LOAD ALONG THE ROUTE,TURN LEFT INTO LINTON JONES ROAD DROP OFF AND LOAD,TURN LEFT INTO RAILWAY STREET INTO GERMISTON STATION TAXI RANK DROP OFF AND LOAD.

RETURN ROUTE: FROM THE TAXI RANK, TURN LEFT INTO RAILWAY STREET, TURN RIGHT INTO LINTON JONES, TURN RIGHT INTO COLLINWADE STREET, AND RETURN BACK SAME ROUTE TO MOLELEKI EXTENSION 2 TEMPORARY ALLOCATED TAXI RANK.

7.1.1.3 ZONKIZIZWE EXTENTION 2 (SUNRISE) TEMPORARY ALLOCATED TAXI RANK (Origin), GERMISTON STATION MAIN TAXI RANK (Destination) - GPEMM*KAPTA)1303A1(1000B31001N300138079)FROM ZONKIZIZWE EXTENSION 2(SUNRISE) TEMPORARY ALLOCATED TAXI RANK LOAD,PROCEED STRAIGHT INTO KHOTSO STREET,TURN LEFT INTO MERCURY STREET AND VERNUS STREET DROP OFF AND LOAD,PROCEED STRAIGHT INTO BIERMAN STREET,PROCEED STRAIGHT AND JOIN BRICKFIELD ROAD,PROCEED STRAIGHT AND JOIN LEONDALE ROAD DROP OFF AND LOAD,PROCEED STRAIGHT AND JOIN OSBORN ROAD DROP OFF AND LOAD,TURN RIGHT INTO OLIVIER ROAD,PROCEED STRAIGHT INTO MEYER STREET,TURN LEFT INTO ELSBURG ROAD DROP OFF AND LOAD,PROCEED STRAIGHT INTO MEYER STREET DROP OFF AND LOAD,TURN RIGHT INTO JACK STREET DROP OFF AND LOAD,PROCEED STRAIGHT AND JOIN PARK,TURN RIGHT INTO RAILWAY STREET TURN LEFT INTO GERMISTON STATION TAXI RANK DROP OFF AND LOAD.

RETURN ROUTE: FROM THE TAXI RANK TURN RIGHT INTO PLANTATION ROAD, TURN LEFT INTO RAILWAY STREET, TURN RIGHT INTO LINTON JONES, TURN LEFT INTO VICTORIA STREET, TURN LEFT INTO ELSBURG AND RETURN BACK THE SAME ROUTE TO KATLEHONG HOSPITAL TAXI RANK.

7.1.1.3 ZONKIZIZWE EXTENTION 2 (SUNRISE) TEMPORARY ALLOCATED TAXI RANK (Origin), GERMISTON STATION MAIN TAXI RANK (Destination) - GPEMM(KAPTA)1307(1000B31001N300138081)FROM ZONKIZIZWE EXTENSION 2 (SUNRISE) KATLEHONG SOUTH LOAD,TURN RIGHT INTO MERCURY STREET DROP OFF AND LOAD CORNER OF VERNUS STREET AND MERCURY STREET,PROCEED STRAIGHT INTO BRICKFIELD STREET,TURN LEFT INTO N3,OFF RAMP INTO M2 EAST,TURN LEFT INTO REFINERY STREET,TURN LEFT INTO SHALAND STREET DROP OFF AND LOAD,RETURN BACK TO REFINERY STREET,TURN LEFT INTO JACK STREET,PROCEED STRAIGHT INTO PARK STREET,TURN RIGHT INTO RAILWAY STREET,TURN RIGHT INTO PLANTATION STREET INTO GERMISTON STATION TAXI RANK DROP OFF AND LOAD.

RETURN ROUTE: FROM THE TAXI RANK TURN RIGHT INTO PLANTATION ROAD, TURN RIGHT INTO RAND ROAD, TURN LEFT INTO PARK ROAD, PROCEED STRAIGHT INTO JACK STREET, PROCEED STRAIGHT INTO M2 WEST, PROCED STRAIGHT INTO N3 SOUTH AND RETURN BACK SAME ROUTE TO ZONKIZIZWE EXTENSION 2 (SUNRISE)KATLEHONG SOUTH.

- 7.1.1.3 Zonkesizwe (Zonkesizwe) (Origin), Natalspruit Station (Natalspruit Station) (Destination) -GPEMM(KAPTA)1332(1000A21000AL00138085)FROM ZONKIZIZWE EXTENSION 1, 2 AND 3 TAXI RANKS INTO FIRST AVENUE, JOIN CHAT STREET, TURRN RIGHT INTO MERCURY STREET, TURN LEFT INTO VENUS STREET, TURN RIGHT INTO SONTONGA ROAD, TURN RIGHT INTO HOSPITAL STREET TO NATALSPRUIT TAXI RANK DROP AND/ OR PROCEED WITH KGOTSO STREET, TURN LEFT INTO TSHABALALA STREET THROUGH MANDELA SECTION TO A TEMPORALY ALLOCATED TAXI RANK AT NATALSPRUIT STATION WITH INTERMEDIATE PICK UPS AND DROP OFFS AND RETURN SAME ROUTE.
- 7.1.1.3 Sunrise(Katlehong) (Sunrise(Katlehong)) (Origin), JOHANNESBURG METRO MALL TAXI RANK (Destination) -GPEMM(KAPTA)1313A1(1000B31001RW10138093)FROM ZONKIZIZWE EXT.2 TEMPORARY ALLOCATED TAXI RANK(SUNRISE) LOAD, PROCEED STRAIGHT AND JOIN KGOTSO STREET,TURN RIGHT INTO MERCURY STREET DROP OFF AND LOAD CORNER MERCURY AND VERNUS STREET,PROCEED STRAIGHT AND JOIN BRICKFIELD STREET,PROCEED STRAIGHT INTO LEONDALE ROAD,PROCEED STRAIGHT INTO M2 EAST,OFF RAMP INTO RISSIK STREET DROP OFF,TURN LEFT INTO JEPPE STREET,PROCEED STRAIGHT INTO SAUER STREET DROP OFF,TURN LEFT INTO PIM STREET,INTO BREE TAXI RANK DROP OFF AND LOAD.

RETURN ROUTE: FROM BREE TAXI RANK, PROCEED STRAIGHT INTO PIM STREET, TURN LEFT INTO WEST STREET, TURN LEFT INTO BREE STREET, PROCEED STRAIGHT AND TURN LEFT INTO END, TURN RIGHT INTO ROCKEY STREET, TURN RIGHT INTO SIVE WRIGHT STREET, PROCEED STRAIGHT INTO M2 EAST AND RETURN BACK SAME ROUTE TO SONTONGA MALL TAXI RANK.

- 7.1.1.3 ZONKIZIZWE TAXI RANK (Origin), GERMISTON STATION MAIN TAXI RANK (Destination) -GPEMM(KAPTA)1336(1001OT1001N300138101)FROM ZONKEZIZWE EXTENSION 1,2,3 TAXI RANKS THROUGH THE FOLLOWING STREETS:CHAT STREET, FIRST AVENUE STREET INTO M7(K146), TURN RIGHT INTO MERCURY STREET. PROCEED STRAIGHT TO BRICKFIELD ROAD, LEONDALE ROAD, INTO MEYER STREET AND TURN RIGHT INTO PARK ROAD, TURN RIGHT INTO RAILWAY STREET INTO GERMISTON STATION TAXI RANK DROP OFF AND LOAD AND RETURN BACK SAME ROUTE.
- 7.1.1.3 SPRUITVIEW SHOPPING CENTRE (Origin), Eastgate Mall Rank (Bradford Weg) (Destination) -GPEMM(KAPTA)1315A1(1001US1000HQ00138104)FROM SPRUITVIEW SHOPPING MALL TAXI RANK LOAD,TURN RIGHT INTO MOAGI STREET,TURN RIGHT INTO BRICKFIELD ROAD,PROCEED STRAIGHT INTO LEONDALE 18

ROAD, TURN RIGHT INTO N3 NORTH, PROCEED STRAIGHT AND OFF RAMP INTO VAN BUREN STREET, PROCEED STRAIGHT INTO VAN DE LINDEN ROAD, TURN LEFT INTO SMITH ROAD DROP OFF AND LOAD, TURN RIGHT INTO ANGUS STREET OR TURN LEFT INTO BRADFORD STREET, PROCEED STRAIGHT INTO EAST GATE MALL SHOPPING TAXI RANK DROP OFF AND LOAD RETURN SAME ROUTE UNTIL N3, OFF RAMP INTO LEONDALE ROAD, PROCEED STRAIGHT INTO BRICKFIELD, TURN RIGHT INTO O.J. SILUMA STREET, TURN RIGHT INTO O.A.D MAGAGULA CRESCENT, U-TURN AND PROCEED TO MAGAGULA, TURN LEFT INTO BRICKFIELD STREET, TURN RIGHT INTO MOAGI STREET INTO SPRUITVIEW SHOPPING MALL TAXI RANK DROP OFF AND LOAD.

- 7.1.1.3 SONTONGA TEMPORARY TAXI RANK (KATLEHONG) CNR. M7 & SONTONGA STR. (Origin), ELS PARK TEMP. ALLOCATEDTAXI RANK (Destination) - GPEMM(KAPTA)1309A1(13502710022U00138108)FROM SONTONGA STREET TEMPORARY ALLOCATED TAXI RANK CORNER M7 AND SONTONGA STREET LOAD, TURN LEFT INTO HOSPITAL STREET, TURN LEFT INTO KGOTSO STREET, PROCEED STRAIGHT INTO MASAKHANE STREET WITH DROP OFFS AND PICK UPS, PROCEED STRAIGHT AND JOIN BLACK REEF ROADTURN LEFT AT NEDERVEEN ROAD DROP OFF AND PICK UP, PROCEED STRAIGHT INTO VAN DYK ROAD, DROP OFF AND PICK UP, TURN LEFT INTO HIEDELBURG ROAD, TURN RIGHT INTO KING FISHER ROAD, TURN RIGHT INTO SUNWARD PARK PICK N' PAY DROP OFF AND LOAD AND RETURN THE SAME ROUTETO NATAL SPRUIT HOSPITAL TAXI RANK.
- 7.1.1.3 NATALSPRUIT HOSPITAL TAXI RANK IN KATLEHONG (Origin), LEONDALE (Spruitview) (Destination) -GPEMM(KAPTA)1328A7(1001L51350ZG00138830)FROM NATALSPRUIT HOSPITAL TAXI RANK LOAD, TURN LEFT INTO HOSPITAL STREET, TURN RIGHT INTO SONTONGA ROAD DROP LOAD THROUGH THE FOLLOWING SECTIONS; MOTSAMAI, MOPEDI, PHAKE, PHOKO, PHADIMA, TURN LEFT INTO VLAKPLAAS ROAD, TURN LEFT INTO BRICKFIELD ROAD, TURN LEFT INTO TSAKA STREET, TURN RIGHT INTO O.A.D. MAGAGULA STREET, PROCEED STRAIGHT WITH MAGAGULA DROP OFF AND LOAD TO SPRUITVIEW GARDENS U-TURN AND TURN LEFT INTO 0.P.J. SILUMA DRIVE PROCEED AND JOIN MOAGI STREET, PROCEED STRAIGHT INTO LEONDALE SHOPPING COMPLEX DROP OFF AND LOAD, TURN RIGHT NTO BRICKFIELD ROAD, JOIN LEONDALE ROAD,DROP OFF AND LOAD, TURN RIGHT INTO NOLUTANDO STREET, DROP AND LOAD, PROCEED TO MARBLETON INTO A TEMPORARY ALLOCATED TAXI RANK DROP OFF AND LOAD AND RETURN BACK SAME ROUTE TO KATLEHONG HOSPITAL TAXI RANK.
- 7.1.1.3 Natalspruit hospital (Kgotso Street) (Origin), OAKMORE STATION TAXI RANK (Destination) -GPEMM(KAPTA)1327(1000AH1001K400138832)FROM NATALSPRUIT TAXI RANK INTO KGOTSO STREET JOIN BLACK REEF ROAD, TURN LEFT HEIDELBERG ROAD, TUN RIGHT INTO N3 NORTH FREEWAY, TURN RIGHT INTO N12 FREEWAY, AND TURN LEFT INTO R24 FREEWAY. TURN LEFT INTO BARBARA ROAD, TURN RIGHT INTO BARBAZON ROAD JOIN ANDRE GREYVENSTEIN ROAD, TURN LEFT INTO PREATORIA ROAD PROCEED THROUGH KEMPTON PARK ALONG PRETORIA ROAD M57, TURN LEFT INTO SAM MOLELE DRIVE SOUTH, TURN RIGHT INTO SAM MOLELE DRIVE EAST, TURN RIGHT INTO BRIAN MAZIBUKO DRIVE EAST AND TURN RIGHT INTO OAKMOOR STATION AND RETURN.
- 7.1.1.3 Zonkesizwe (Zonkesizwe) (Origin), Natalspruit Station (Natalspruit Station) (Destination) -GPEMM(KAPTA)1332A1(1000A21000AL00138833)FROM ZONKIZIZWE EXTENSION 1, 2 AND 3 TAXI RANKS INTO FIRST AVENUE, JOIN CHAT STREET, TURRN RIGHT INTO MERCURY STREET, TURN LEFT INTO VENUS STREET, TURN RIGHT INTO SONTONGA ROAD, TURN RIGHT INTO HOSPITAL STREET TO NATALSPRUIT TAXI RANK DROP AND/ OR PROCEED WITH KGOTSO STREET, TURN LEFT INTO TSHABALALA STREET THROUGH MANDELA SECTION TO A TEMPORALY ALLOCATED TAXI RANK AT NATALSPRUIT STATION WITH INTERMEDIATE PICK UPS AND DROP OFFS AND RETURN SAME ROUTE.
- 7.1.1.4 Palmridge (Celtis Street & Palmridge Road) (Origin), JOHANNESBURG METRO MALL TAXI RANK (Destination) -GPEMM(KAPTA)1338(10009X1001RX10138836)FROM PALMRIDGE EXTENTION 6/7 (EMABHODINI) AT CORNER ESONTWENI STREETAND NAMHLANJE STREET, JOIN NAMHLANJE STREET, JOIN CELTIS STREET, TURN RIGHT INTO SONTONGA ROAD, TURN RIGHT INTO M7(K146) TO JOIN N12 NORTH TO STEELDALE. JOIN OLD HEIDELBURG ROAD VIA MARKET INTO M2 WEST. OFF INTO RISSIK ROAD, TURN LEFT INTO JEPPE STREET, TURN RIGHT AT WEST STREET INTO METRO MALL TAXI RANK DROP OFF AND LOAD. (JOINT VENTURE BETWEEN K.A.P.T.A. AND FARADAY TAXI ASSOCIATION). Operated by gata
- 7.1.1.4 PALMRIDGE TEMPORARY ALLOCATED TAXI RANK (Origin), NATALSPRUIT HOSPITAL TAXI RANK IN KATLEHONG (Destination) - GPEMM(KAPTA)1331(10009X1000AH00138837)FROM PALMRIDGE EXTENTION 6/7 (EMABHODINI) AT CORNER ESONTWENI STREETAND NAMHLANJE STREET, JOIN NAMHLANJE STREET, JOIN CELTIS STREET, TURN RIGHT INTO SONTONGA ROAD, TURN LEFT INTO M7 ROAD, TURN RIGHT INTO MPHIKE STREET DROP AND LOAD, VIA RAMOKONOPI WEST POLICE STATION THROUGH THE FOLLOWING SECTIONS: MONISE, MOKOENA, NDLANZI, HLONGWANE, TSOLO AND HLAHATSI DROP AND LOAD, TURN RIGHT INTO KGOTSO STREET, TURN LEFT INTO NATALSPRUIT HOSPITAL TAXI RANK DROP OFFF AND LOAD AND RETURN BACK SAME ROUTE.

- 7.1.1.4 PALMRIDGE TEMPORARY ALLOCATED TAXI RANK (Origin), NATALSPRUIT HOSPITAL TAXI RANK IN KATLEHONG (Destination) - GPEMM(KAPTA)1331A1(1001P21001L500138838)FROM PALMRIDGE EXTENTION 6 AT CORNER UMQANDANE AND SONTONGA TAXI RANK TURN LEFT INTO UMQANDANE STREET, TURN LEFT INTO UDENGE STREET, TURN LEFT INTO UMBULUZI STREET, TURN RIGHT INTO SEFOKOBELEA STREET, TURN LEFT INTO CELTIS STREET, TURN RIGHT INTO COMPRETUM DRIVE, TURN RIGHT INTO CELTIS STREET, TURN LEFT INTO PALMRIDGE ROAD, JOIN MASAKHANE ROAD, TURN LEFT INTO VENUS STREET, TURN RIGHT INTO KGOTSO STREET DROP/LOAD, TURN LEFT INTO NATALSPRUIT HOSPITAL TAXI RANK DROP AND LOAD RETURN SAME ROUTE.
- 7.1.1.4 PALMRIDGE TEMPORARY ALLOCATED TAXI RANK (Origin), HENNIE ALBERTS (Meyersdal) (Destination) -GPEMM(KAPTA)1335(1001P21355GH00138839)FROM PALMRIDGE EXTENSION 1, 2,3,4,5,6,7,8. AND TAXI RANK INTO UMQANDANE STREET, NAMHLANJE STREET, UMBULUZI STREET, CELTIS STREET, COBRETOM STREET, PALMRIDGE ROAD, TURN LEFT INTO M7. JOIN KLIPRIVIER ROAD, TURN RIGHT INTO ANDRIES ROAD, TURN LEFT INTO DEVAAL STREET, JOIN MATHILDA STREET, PROCEED TO HENNIE ALBERTS STREET, CONTINUE TO MEYERSDAL TEMPORARY ALLOCATED TAXI RANK DROP. OFF AND LOAD AND RETURN BACK SAME ROUTE.
- 7.1.1.4 PALMRIDGE TEMPORARY ALLOCATED TAXI RANK (Origin), ALBERTON DU PLESSIS TAXI RANK (Destination) -GPEMM(KAPTA)1334(1001P21001OQ00138840)FROM PALMRIDGE EXTENSION 1, 2, 3, 4, 5, 6, 7, AND 8 ANY OTHER NEW DEVELOPMENTS INTO THE FOLLOWING STREETS: UMQANDANE STREET, NAMHLANJE STREET, UMBULUZI STREET, CELTIS STREET, COMBRETUM STREET, PALMRIDGE ROAD, SONTONGA ROAD, TURN LEFT INTO M7 JOIN OLD VEREENIGING ROAD INTO OLD HEIDELBURG ROAD TURN RIGHT INTO RING ROAD WEST, PROCEED AND JOIN RING ROAD EAST, TURN RIGHT INTO DU PLESSIS STREET, TURN LEFT INTO DU PLESSIS TAXI RANK DROP OFF AND LOAD AND RETURN.

(THE OPERATION IS A JOINT VENTURE BETWEEN G.A.T.A. AND KAPTA).

7.1.1.4 SONTONGA TEMPORARY TAXI RANK (KATLEHONG) CNR. M7 & SONTONGA STR. (Origin), GERMISTON STATION MAIN TAXI RANK (Destination) - GPEMM(KAPTA)1301A1(134ZRN1001N300138881)FROM SONTONGA TEMPORARY ALLOCATED TAXI RANK CORNER M7 AND SONTONGA STREET,LOAD,PROCEED STRAIGHT INTO SONTONGA SHOPPING MALL LOAD,PROCEED STRAIGHT INTO KATLEHONG RECREATION CENTRE LOAD ALONG THE ROUTE,PROCEED STRAIGHT INTO MASAKHANE STREET,DROP OFF AND LOAD,PROCEED STRAIGHT INTO BLACK REEF ROAD,PROCEED STRAIGHT INTO WITS RIFLES DRIVE DROP OFF AND LOAD,PROCEED STRAGHT INTO RUSSEL ROAD DROP OFF AND LOAD,PROCEED STRAIGHT INTO LAKE ROAD DROP OFF AND LOAD,PROCEED STRAIGHT INTO JOUBERT STREET DROP OFF AND LOAD,TURN LEFT INTO MEYER STREET DROP OFF AND LOAD,TURN RIGHT INTO PARK STREET DROP OFF AND LOAD,TURN RIGHT INTO RAILWAY STREET DROP OFF AND LOAD,TURN LEFT INTO PARK STREET DROP OFF INTO GERMISTON STATION TAXI RANK DROP OFF AND LOAD.

RETURN ROUTE: FROM THE TAXI RANK TURN RIGHT INTO PLANTATION ROAD, TURN RIGHT INTO RAND ROAD, TURN LEFT INTO PARK ROAD, TURN LEFT INTO VICTORIA STREET, TURN RIGHT INTO GEORGE STREET, TURN LEFT INTO JOUBERT STREET AND RETURN BACK SAME ROUTE TO NATALSPRUIT HOSPITAL TAXI RANK.

ALTERNATIVE RETURN ROUTE: FROM THE TAXI RANK TURN RIGHT INTO PLANTATION ROAD, TURN LEFT INTO RAILWAY STREET, TURN RIGHT INTO OOSTHUIZEN STREET OR LINTON JONES STREET, PROCEED STRAIGHT AND JOIN POWER STREET, TURN LEFT INTO JOUBERT STREET AND RETURN BACK SAME ROUTE TO NATALSPRUIT HOSPITAL TAXI RANK.

7.1.1.4 PALMRIDGE TEMPORARY ALLOCATED TAXI RANK (Origin), VEREENIGING MAIN TAXI RANK (Destination) -GPEMM(KAPTA)1337(1001P21001GD10138882)FROM PALMRIDGE EXTENSION 1,2,3,4,5,6,7, AND 8 TAXI RANKS INTO MQANDANE STREET, JOIN NAMHLANJE STREET, JOIN CELTIS STREET, TURN RIGHT INTO SONTONGA ROAD,TURN LEFT INTO M7,TURN RIGHT INTO OLD VEREENIGING ROAD,TURN RIGHT INTO N12 FREEWAY, TURN LEF INTO MEYERTON OFF RAMP, DROP OFF,RETURN BACK TO N12 FREWAY,OFF RAMP INTO VOORTREKKER ROAD, INTO VEREENIGING MAIN TAXI RANK DROP OFF AND LOAD AND RETURN BACK SAME ROUTE.

(THE OPERATION IS A JOINT VENTURE WITH MEYERTON AFRICAN TAXI ASSOCIATION).

7.1.1.4 Natalspruit hospital (Kgotso Street) (Origin), ALEXANDRA PAN AFRICA TAXI RANK (Destination) -GPEMM(KAPTA)1330(1000AH1001NM10138883)FROM NATALSPRUIT TAXI RANK LOAD, INTO KGOTSO STREET, JOIN MASAKHANE STREET, JOIN BLACK REEF ROAD, TURN LEFT INTO HEIDELBERG ROAD, TURN RIGHT INTO N3 FREEWAY, TURN LEFT INTO MOODERFONTEIN OFF RAMP, TURN RIGHT INTO WORDS ROAD DROP LOAD NEAR EDENVALE HOSPITAL TURN LEFT INTO MAIN ROAD INTO CANNING ROAD JOIN NINTH AVENUE, TURN RIGHT INTO LOUIS BOTHA DRIVE DROP LOAD, TURN RIGHT INTO SECOND AVENUE INTO PAN AFRICAN TAXI RANK AND RETURN SAME ROUTE. (JOINT VENTURE - ATA) 7.1.1.4 Natalspruit hospital (Kgotso Street) (Origin), GERMISTON STATION MAIN TAXI RANK (Destination) -GPEMM(KAPTA)1302(1000AH1001N300138893)FROM NATALSPRUIT HOSPITAL TAXI RANK LOAD, TURN LEFT INTO HOSPITAL STREET, TURN LEFT INTO KGOTSO STREET DROP OFF AND LOAD, PROCEED STRAIGHT INTO MASAKHANE STREET DROP OFF AND LOAD, PROCEED STRAIGHT INTO BLACK REEF ROAD, PROCEED STRAIGHT INTO WITS RIFLES DRIVE DROP OFF AND LOAD, PROCEED STRAIGHT INTO RUSSEL ROAD DROP OFF AND LOAD, PROCEED STRAIGHT INTO LAKE ROAD DROP OFF AND LOAD, PROCEED STRAIGHT INTO JOUBERT STREET DROP OFF AND LOAD, TURN LEFT INTO MEYER STREET DROP OFF AND LOAD, TURN RIGHT INTO JACK STREET DROP OFF AND LOAD, TURN RIGHT INTO RAILWAY STREET DROP OFF AND LOAD, TURN LEFT INTO PLANTATION ROAD DROP OFF INTO GERMISTON STATION TAXI RANK DROP OFF AND LOAD.

RETURN ROUTE: FROM THE TAXI RANK TURN RIGHT INTO PLANTATION ROAD, TURN RIGHT INTO RAND ROAD, TURN LEFT INTO PARK ROAD, TURN LEFT INTO VICTORIA STREET, TURN RIGHT INTO GEORGE STREET, TURN LEFT INTO JOUBERT STREET AND RETURN BACK SAME ROUTE TO NATALSPRUIT HOSPITAL TAXI RANK.

- 7.1.1.4 Germiston Station (Between Park & Railway Street) (Origin), Wadeville North (Osborn Road) (Destination) -GPEMM(KAPTA)1308A1(1000HU1000B200139158)FROM GERMISTON JOURBET STREET TEMPORALY ALLOCATED TAXI RANK LOAD, TURN RIGHT INTO PARK ROAD, TURN LEFT INTO VICTORIA ROAD AND PROCEED TO ELSBURG ROAD, TURN LEFT INTO VOORTREKKER ROAD, TURN LEFT INTO BRUG STREET, TURN RIGHT INTO GERMISTON HEIDELBERG ROAD, TURN RIGHT INTO GRACELAND VILLAGE AND WADEVILLE INDUSTRIAL SITE INT A TEMPORALY ALLOCATED RANK
- 7.1.1.5 NATALSPRUIT HOSPITAL TAXI RANK IN KATLEHONG (Origin), SUNWARD PARK PICK' PAY TEMPORARY ALLOCATED TAXI RANK (Destination) - GPEMM(KAPTA)1309(1001L510022U00139166)FROM NATALSPRUIT HOSPITAL TAXI RANK LOAD, TURN LEFT INTO HOSPITAL STREET, TURN LEFT INTO KGOTSO STREET, PROCEED STRAIGHT INTO MASAKHANE STREET DROP OFF AND LOAD, PROCEED STRAIGHT AND JOIN BLACK REEF ROAD DROP OFF AND LOAD, TURN LEFT INTO NEDERVEEN ROAD DROP OFF AND LOAD, PROCEED STRAIGHT INTO VAN DYK ROAD, DROP OFF AND LOAD, TURN LEFT INTO HEIDELBURG ROAD, TURN RIGHT INTO KINGFISHER ROAD, TURN RIGHT INTO SUNWARD PARK PICK N' PAY DROP OFF AND LOAD AND RETRUN BACK SAME ROUTE TO NATALSPRUIT HOSPITAL TAXI RANK.
- 7.1.1.5 Natalspruit hospital (Kgotso Street) (Origin), Piet Retief (Piet Retief) (Destination) -GPEMM(KAPTA)1324A1(1000AH8201I410139170)FROM NATALSPRUIT TAXI RANK INTO KGOTSO STREET JOIN BLACK REEF ROAD, TURN RIGHT INTO DEKEMA ROAD, TURN LEFT INTO OSBORN ROAD, TURN RIGHT INTO SOUTH RAND FREEWAY N17 EAST PROCEED STRAIGHT TO LEANDRA, KINROSS, TRICHARD, BETHAL, ERMELO, TURN RIGHT INTO R65 TO AMSTERDAM DROP AND LOAD, TURN RIGHT INTO R33 TURN LEFT INTO N2 TO PIET RETIEF DROP AND LOAD, AND RETURN SAME ROUTE TO KATHLEHONG HOSPITAL TAXI RANK.
- 7.1.1.5 NATALSPRUIT HOSPITAL TAXI RANK IN KATLEHONG (Origin), ROETS (Vosloorus) (Destination) -GPEMM(KAPTA)1328A3(1001L51350X100139172)FROM NATALSPRUIT HOSPITAL TAXI RANK LOAD, TURN LEFT INTO HOSPITAL STREET, TURN RIGHT INTO SONTONGA STREET, TURN LEFT INTO VLAKPLAAS ROAD DROP OFF AND LOAD, PROCEED STRAIGHT INTO BARRY MARAIS DRIVE DROP OFF AND LOAD, TURN LEFT INTO MOKGAKWE STREET, TURN RIGHT INTO M.C BOTHA DRIVE, TURN LEFT INTO ROETS DRIVE DROP OFF AND LOAD, TURN LEF TINTO NGUZA STREET TEMPORARY ALLOCATED TAXI RANK DROP OFF AND LOAD AND RETURN BACK SAME ROUTE TO KATHLEHONG HOSPITAL TAXI RANK.
- 7.1.1.5 MPHIKE STREET TEMPORARY TAXI RANK (KATLEHONG) (Origin), GERMISTON STATION MAIN TAXI RANK (Destination) - GPEMM(KAPTA)1301.A4(1352C11001N300139601)FROM MPHIKE TEMPORARY ALLOCATED TAXI RANK LOAD,TURN LEFT INTO SONTONGA STREET LOAD,TURN RIGHT INTO MASAKHANE STREET,DROP OFF AND LOAD,PROCEED STRAIGHT INTO BLACK REEF ROAD,PROCEED STRAIGHT INTO WITS RIFLES DRIVE DROP OFF AND LOAD,PROCEED STRAIGHT INTO RUSSEL ROAD DROP OFF AND LOAD,PROCEED STRAIGHT INTO LAKE ROAD DROP OFF AND LOAD DROP OFF AND LOAD,PROCEED STRAIGHT DROP OFF AND LOAD,TURN LEFT INTO MEYER STREET DROP OFF AND LOAD,TURN RIGHT INTO PARK STREET DROP OFF AND LOAD,TURN RIGHT INTO RAILWAY STREET DROP OFF AND LOAD,TURN LEFT INTO PLANTATION ROAD DROP OFF INTO GERMISTON STATION TAXI RANK DROP OFF AND LOAD.

RETURN ROUTE: FROM THE TAXI RANK TURN RIGHT INTO PLANTATION ROAD, TURN RIGHT INTO RAND ROAD, TURN LEFT INTO PARK ROAD, TURN LEFT INTO VICTORIA STREET, TURN RIGHT INTO GEORGE STREET, TURN LEFT INTO JOUBERT STREET AND RETURN BACK SAME ROUTE TO NATALSPRUIT HOSPITAL TAXI RANK.

ALTERNATIVE RETURN ROUTE: FROM THE TAXI RANK TURN RIGHT INTO PLANTATION ROAD, TURN LEFT INTO RAILWAY STREET, TURN RIGHT INTO OOSTHUIZEN STREET OR LINTON JONES STREET, PROCEED STRAIGHT AND JOIN POWER STREET, TURN LEFT INTO JOUBERT STREET AND RETURN BACK SAME ROUTE

TO NATALSPRUIT HOSPITAL TAXI RANK.

- 1) AOGPGP0111539 2) MJ KUBHEKA 4511295396081
 3) PO BOX 137, DE DEUR, VEREENIGING, 1884

 8
 ORANGE VAAL TAXI ASSOCIATION (INHLANGANO)

 4) LGPGP0120421
 Replacement of Vehicle
 5) 1 x 21 (Seating)

 6)
 Gazette Number:
 INCR/DECR 039 (21 Jun 2012)
- 7.1.) Proposed List of Routes
- 7.1.1.) Minibus taxi-type service
- 7.1.1.1. RESIDENSIA TEMPORARY ALLOCATED TAXI RANK (Origin), BEACONSFIELD (R28) (Vereeniging) (Destination) -GPSDMOVTA1102 A1(1001HT13476Q00050916)FROM RESIDENSIA TEMPORARY ALLOCATED TAXI RANK JOIN SEBE STREET TURN RIGHT INTO JOHAN VAN DER MERWE STREET TURN LEFT INTO VILAKAZI STREET AND LOADING ALONG THE FOLLOWING ZONES: ZONE 6, 7, 8, 10,11 AND 12 DROP OFF AND LOAD TURN LEFT INTO MOSHOESHOE ROAD TURN RIGHT INTO LEROTHODI STREET AT THE CLINIC TURN LEFT INTO ZONE 13 PROCEED STRAIGHT AND TURN RIGHT AND LEFT INTO ZONE 14 TURN LEFT AT ZONE 14 SHOPPING COMPLEX ALONG THE ROUTE DROP OFF AND LOAD TURN RIGHT INTO MOSHOESHOE ROAD PROCEED STRAIGHT AND TURN LEFT INTO R28 JOIN BOYLOUW BLVD JOIN BEACONSFIELD AVENUE AT CORNER VAN RIEBECK AND BEACONSFIELD AVENUE DROP OFF PROCEED CORNER JOUBERT STREET AND BEACONSFIELD DROP OFF PROCEED CORNER LESLIE AND BEACONSFIELD DROP OFF IN VEREENIGING DROP OFF AT CORNER BEACONSFIELD AND VOORTREKKER PROCEED STRAIGHT UP TO VEREENIGING TAXIDO JUNCTION PLATFORM 13 & 14 TAXI RANK DROP OFF AND LOAD TURN LEFT INTO BEACONSFIELD AVENUE RETURN THE SAME ROUTE TO RESIDENSIA TEMPORARY ALLOCATED TAXI RANK.
- 7.1.1.2. RESIDENSIA TEMPORARY ALLOCATED TAXI RANK (Origin), BEACONSFIELD (R28) (Vereeniging) (Destination) -GPSDMOVTA1102A2(1001HT13476Q00050914)FROM RESIDENSIA TEMPORARY ALLOCATED TAXI RANK JOIN SEBE STREET PROCEED STRAIGHT TURN RIGHT AND JOIN JOHAN VAN DER MERWE STREET JOIN SELBORN ROAD ALONG THE ROUTE DROP OFF AND LOAD PASS ZONE 7 CLINIC INTO SMALL FARM EVATON (ZONE 8) PROCEED STRAIGHT AND TURN LEFT INTO BOUNDARY ROAD PASS MAKGALEMELE SHOPPING CENTRE TILL JOIN MOSHOESHOE ROAD TURN LEFT INTO MOSHOESHOE ROAD DROP OFF AND LOAD PROCEEDING ALONG THIS ROUTE DROP OFF AND LOAD AT FOLLOWING POINTS: ZONE 12, 11, 10, MASOHENG POST OFFICE, SEBOKENG HOSTEL, SEBOKENG HOSPITAL, HOUTKOPHEUWEL SOCIAL WELFARE DEPARTMENT AND AT CLINIX PROCEED STRAIGHT ON FRIKKIE MEYER EXTENSION TURN LEFT INTO R28 JOIN BOY LOUW ROAD JOIN BEACONSFIELD AVENUE AT CORNER VAN RIEBECK AND BEACONSFIELD AVENUE DROP OFF PROCEED CORNER JOUBERT STREET AND BEACONSFIELD DROP OFF PROCEED CORNER LESLIE AND BEACONSDFIELD DROP OFF IN VEREENIGING DROP OFF PROCEED CORNER LESLIE AND BEACONSDFIELD DROP OFF IN VEREENIGING DROP OFF AT CORNER BEACONSFIELD AND VOORTREKKER PROCEED STRAIGHT UP TO VEREENIGING TAXIDO JUNCTION PLATFORM 13 & 14 TAXI RANK DROP OFF AND LOAD TURN LEFT INTO UNION ROAD TURN RIGHT INTO SENATOR MARKS AVENUE TURN RIGHT INTO BOTHA AVENUE TURN LEFT INTO BEACONSFIELD AVENUE RETURN BACK THE SAME ROUTE TO RESIDENSIA TEMPORARY ALLOCATED TAXI RANK.
- 7.1.1.3. RESIDENSIA TEMPORARY ALLOCATED TAXI RANK (Origin), HOUTKOP (Houtkop) (Destination) -GPSDMOVTA1102A(1001HT1346RS00050915)FROM RESIDENSIA TEMPORARY ALLOCATED TAXI RANK JOIN SEBE STREET PROCEED STRIAGHT INTO EASTERN BY-PASS LOADING ALONG THE ROUTE JOIN LEBOHANG MAHATA STREET PASS EARTONSIDE STATION PROCEED TO KWAGASTROOM STATION PROCEED TO CORNER LEBOHANG MAHATA AND HOUTKOP WEG TURN LEFT INTO HOUTKOP WEG TURN LEFT INTO HOUTKOP WEG ALONG THE ROUTE DROP OFF AND LOAD TURN RIGHT INTO VAN RIEBECK STREET ALONG THE ROUTE DROP OFF AND LOAD AND LEFT INTO DE VILLIERS AVENUE DROP OFF AND LOAD AND RIGHT INTO LESLIE STREET DROP OFF AND LOAD TURN LEFT INTO BEACONSFIELD AVENUE DROP OFF AND LOAD CORNER BEACONSFIELD AND VOORTREKKER DROP OFF AND LOAD PROCEED STRAIGHT INTO VEREENIGING TAXIDO JUNCTION PLATFORM 20, 21, & 22 TAXI RANK DROP OFF AND LOAD TURN RIGHT INTO UNION ROAD LEFT INTO DE VILLIERS RIGHT INTO VOORTREKKER STREET LEFT INTO JAN SMUTS AVENUE RIGHT INTO VAN RIEBECK AVENUE RIGHT INTO HOUTKOP WEG AND RETURN THE SAME ROUTE TO RESIDENSIA TEMPORARY ALLOCATED TAXI RANK.
- 7.1.1.4. RESIDENSIA TEMPORARY ALLOCATED TAXI RANK (Origin), VEREENIGING TAXIDO JUCTION TAXI RANK (Destination) - GPSDMOVTA1102(1001HT1001I300050925)FROM RESIDENSIATEMPORARY ALLOCATED TAXI RANK TURN LEFT INTO UNION ROAD AND RIGHT PROCEED TURN LEFT INTO ADAMS ROAD ALONG THE ROUTE DROP OFF AND LOAD TURN LEFT INTO MOSHOESHOE ROAD DROP OFF AND LOAD PROCEED STRAIGHT AND TURN LEFT INTO R28 JOIN BOYLOUW BLVD JOIN BEACONSFIELD AVENUE AT CORNER VAN RIEBECK AND BEACONSFIELD AVENUE DROP OFF PROCEED CORNER JOUBERT STREET AND BEACONSFIELD DROP OFF PROCEED CORNER LESLIE AND BEACONSDFIELD DROP OFF IN VEREENIGING DROP OFF AT CORNER BEACONSFIELD AND VOORTREKKER PROCEED STRAIGHT UP TO VEREENIGING TAXIDO JUNCTION PLATFORM 20, 21 & 22 TAXI RANK DROP OFF AND LOAD TURN LEFT INTO UNION ROAD

TURN RIGHT INTO SENATOR MARKS AVENUE TURN RIGHT INTO BOTHA AVENUE TURN LEFT INTO BEACONSFIELD AVENUE RETURN THE SAME ROUTE TO RESIDENSIA TEMPORARY ALLOCATED TAXI RANK.

- 7.1.1.5. RESIDENSIA TEMPORARY ALLOCATED TAXI RANK (Origin), DUNCANVILLE TEMPORARY ALLOCATED TAXI RANK (Destination) - GPSDMOVTA1101A(1001HT1001IR00051514)FROM RESIDENSIA TEMPORARY ALLOCATED TAXI RANK JOIN SEBE STREET TURN RIGHT INTO NYEMBEZI STREET TURN LEFT INTO VILAKAZI STREET AND LOADING ALONG THE FOLLOWING ZONES: ZONE 6,7,8,10,11 AND 12 DROP-OFF AND LOAD TURN LEFT INTO MOSHOESHOE ROAD TURN RIGHT INTO LEROTHEDI STREET AT THE CLINIC, TURN LEFT INTO ZONE 13 PROCEED STRAIGHT AND TURN RIGHT AND LEFT INTO ZONE 14 TURN LEFT AT ZONE 14 SHOPPING COMPLEX ALONG THE ROUTE DROP-OFF AND LOAD, TURN RIGHT INTO MOSHOESHOE ROAD TURN LEFT INTO HOUTKOP WEG TURN PROCEED AND TURN LEFT INTO SENATOR ROAD AVENUE. DROP-OFF AND LOAD AT KOPANONG HOSPITAL PROCEED AND TURN RIGHT JOIN RING ROAD, LEFT INTO CHECKERS SHOPPING COMPLEX, DUNCANVILLE TEMPORARY ALLOCATED TAXI RANK DROP-OFF AND LOAD AND RETURN THE SAME ROUTE TO RESIDENSIA TEMPORARY ALLOCATED TAXI RANK.
- 7.1.1.6. RESIDENSIA TEMPORARY ALLOCATED TAXI RANK (Origin), DUNCANVILLE TEMPORARY ALLOCATED TAXI RANK (Destination) - GPSDMOVTA1101(1001HT1001IR00050921)FROM RESIDENSIA TEMPORARY ALLOCATED TAXI RANK JOIN SEBE STREET TURN RIGHT INTO NYEMBEZI STREET TURN LEFT INTO VILAKAZI STREET AND LOADING ALONG THE FOLLOWING ZONES: ZONE 6, 7, 8, 10,11 AND 12 DROP OFF AND LOAD TURN LEFT INTO MOSHOESHOE ROAD TURN RIGHT INTO LEFOTHODI STREET AT THE CLINIC TURN LEFT INTO ZONE 13 PROCEED STRAIGHT AND TURN RIGHT AND LEFT INTO ZONE 14 TURN LEFT AT ZONE 14 SHOPPING COMPLEX ALONG THE ROUTE DROP OFF AND LOAD TURN RIGHT INTO MOSHOESHOE ROAD TURN LEFT INTO HOUTKOP WEG TURN LEFT INTO HOUTKOP WEG PROCEED AND TURN RIGHT JOIN RING ROAD LEFT INTO HOUTKOP OFF AND LOAD AT KOPANONG HOSPITAL PROCEED AND TURN RIGHT JOIN RING ROAD LEFT INTO CHECKERS SHOPPING COMPLEX DUNCANVILLE TEMPORARY ALLOCATED TAXI RANK DROP OFF AND LOAD AND RETURN THE SAME ROUTE TO RESIDENSIA TEMPORARY ALLOCATED TAXI RANK.
- 1) AOGPGP0111545 2) J JOSEPH 5603035127089
 3) 42-7TH STR, WHITE RIDGE, FLORIDA, 1709

 6
 JOHANNESBURG COMMUNITY TAXI ASSOCIATION

 4) LGPGP0118513
 Replacement of Vehicle

 6)
 Gazette Number:

 1 NCR/DECR 039 (21 Jun 2012)
- 7.1.) Proposed List of Routes
- 7.1.1.) Minibus taxi-type service
- 7.1.1.1. Greymont (Northcliff) (Origin), JOHANNESBURG METRO MALL TAXI RANK (Destination) -
 - GPCOJ(JCTA)3101(1206111001RW00058621)START ROCKCLIFF DRIVE (C/O ROCKCLIFF DR AND COLUMBIA RD), CONTINUE FIFTH ROAD, TURN RIGHT NINTH STREET, TURN LEFT WEST ROAD, TURN RIGHT LONG ROAD, TURN LEFT EIGHTH STREET, TURN LEFT MEYER ROAD, CONTINUE JOHANNES ROAD, TURN RIGHT CORONATION STREET, CONTINUE EDWARD ROAD, CONTINUE THORNTON ROAD, TURN LEFT TENBY STREET, TURN RIGHT LEWES ROAD, TURN RIGHT PERTH ROAD, TURN LEFT AKADEMIE ROAD, TURN RIGHT STUDENTE AVENUE, CONTINUE BANFF AVENUE, TURN LEFT HAMPTON AVENUE, TURN RIGHT RIPLEY ROAD, TURN LEFT CAROLINE STREET, TURN LEFT GOUSBLOM STREET, TURN RIGHT AANDBLOM STREET, CONTINUE FIRST STREET, TURN RIGHT KRAUSE STREET, TURN LEFT EIGHTH STREET, TURN RIGHT DE LA REY STREET, CONTINUE SUBWAY STREET, TURN LEFT CARR STREET, TURN RIGHT BURGHERSDORP STREET, CONTINUE BREE STREET, TURN RIGHT KRUIS STREET, TURN RIGHT JEPPE STREET, TURN RIGHT SAUER STREET, END (C/O SAUER ST AND PIM ST)

RETURN ROUTE

START PIM STREET (C/O PIM ST AND SAUER ST), TURN RIGHT SIMMONDS STREET, TURN RIGHT JEPPE STREET, CONTINUE MINNAAR STREET, TURN RIGHT MALHERBE STREET, TURN LEFT BREE STREET, CONTINUE BURGHERSDORP STREET, TURN LEFT CARR STREET, TURN RIGHT SUBWAY STREET, CONTINUE DE LA REY STREET, TURN LEFT EIGHTH STREET, TURN RIGHT KRAUSE STREET, TURN LEFT FIRST STREET, CONTINUE AANDBLOM STREET, TURN LEFT GOUSBLOM STREET, TURN RIGHT CAROLINE STREET, TURN LEFT SYMONS ROAD, TURN RIGHT COLLINS STREET, TURN RIGHT RIPLEY ROAD, TURN LEFT HAMPTON AVENUE, TURN RIGHT BANFF AVENUE, CONTINUE STUDENTE AVENUE, TURN LEFT AKADEMIE ROAD, TURN RIGHT PERTH ROAD, TURN LEFT LEWES ROAD, TURN LEFT TENBY STREET, TURN RIGHT THORNTON ROAD, CONTINUE EDWARD ROAD, CONTINUE CORONATION STREET, TURN LEFT JOHANNES ROAD, CONTINUE MEYER ROAD, TURN RIGHT EIGHTH STREET, TURN RIGHT LONG ROAD, TURN LEFT WEST ROAD, TURN RIGHT NINTH STREET, TURN LEFT FIFTH ROAD, CONTINUE ROCKCLIFF DRIVE, END (C/O ROCKCLIFF DR AND COLUMBIA RD)

7.1.1.2. BANFIELD - BARKER (Origin), JOHANNESBURG METRO MALL TAXI RANK (Destination) -GPCOJ(JCTA)3102(1A4D491001RW00058622)START BANFIELD (C/O BANFIELD ST. AND BAKER ST.), TURN LEFT RICHARD ROAD, TURN LEFT BANFIELD, CONTINUE CHARLES, TURN RIGHT HAMILTON, TURN LEFT FUEL, CONTINUE FUEL, CONTINUE HARMONY, TURN RIGHT PORTLAND, CONTINUE HIGH, CONTINUE BARTLETT, TURN RIGHT QUEENS, CONTINUE QUEENS, CONTINUE BREE STREET, CONTINUE BREE STREET, CONTINUE BREE STREET, TURN RIGHT KRUIS STREET, TURN RIGHT JEPPE STREET, TURN RIGHT SAUER STREET, END (C/O SAUER ST. AND PIM ST.)

RETURN ROUTE

START PIM (C/O SAUER ST. AND PIM ST.) , TURN RIGHT SIMMONDS, TURN RIGHT JEPPE, CONTINUE MINNAAR, TURN RIGHT MALHERBE, TURN LEFT BREE, CONTINUE QUEENS, TURN RIGHT QUEENS, TURN LEFT BARTLETT, CONTINUE HIGH, CONTINUE PORTLAND, TURN LEFT HARMONY, CONTINUE FUEL, TURN RIGHT HAMILTON, TURN LEFT CHARLES, TURN RIGHT RICHARD ROAD, TURN RIGHT BANFIELD, END (C/O BANFIELD RD AND BARKER ST)

7.1.1.3. BANFIELD - BARKER (Origin), JOHANNESBURG METRO MALL TAXI RANK (Destination) -GPCOJ(JCTA)3102.A1(1A4D491001RW00058623)START BANFIELD ROAD (C/O BANFIELD RD AND BAKER RD), CONTINUE CHARLES STREET, TURN RIGHT HAMILTON STREET, TURN LEFT RUBEN AVENUE, TURN RIGHT STEYTLER STREET, TURN LEFT FUEL ROAD, CONTINUE HARMONY STREET, TURN RIGHT PORTLAND AVENUE, CONTINUE HIGH STREET, CONTINUE BARTLETT ROAD, TURN RIGHT QUEENS ROAD, TURN LEFT QUEENS ROAD, CONTINUE BREE STREET, CONTINUE BARTLETT ROAD, TURN LEFT END STREET, TURN RIGHT ROCKEY STREET, CONTINUE BREE STREET, TURN RIGHT SIVEWRIGHT AVENUE, TURN RIGHT CHARLES STREET, CONTINUE MOSELEY STREET, TURN RIGHT END STREET, TURN LEFT JEPPE STREET, TURN RIGHT SAUER STREET, END SAUER STREET (C/O SAUER ST AND PIM ST)

RETURN ROUTE

START PIM STREET (C/O PIM ST AND SAUER ST), TURN RIGHT SIMMONDS STREET, TURN LEFT BREE STREET, TURN LEFT END STREET, TURN RIGHT ROCKEY STREET, CONTINUE ERROR STREET, TURN RIGHT SIVEWRIGHT AVENUE, TURN RIGHT CHARLES STREET, CONTINUE MOSELEY STREET, TURN RIGHT END STREET, TURN LEFT JEPPE STREET, CONTINUE JEPPE STREET, CONTINUE MINNAAR STREET, TURN RIGHT MALHERBE STREET, TURN LEFT BREE STREET, CONTINUE QUEENS ROAD, TURN RIGHT QUEENS ROAD, TURN LEFT BARTLETT ROAD, CONTINUE HIGH STREET, CONTINUE PORTLAND AVENUE, TURN LEFT HARMONY STREET, CONTINUE FUEL STREET, TURN RIGHT STEYTLER ROAD, TURN LEFT RUBEN AVENUE, TURN RIGHT HAMILTON STREET, TURN LEFT CHARLES STREET, CONTINUE BANFIELD ROAD, END BANFIELD ROAD (C/O BANFIELD RD AND BAKER RD)

- 7.1.1.4. Waterval Estate (Northcliff) (Origin), JOHANNESBURG METRO MALL TAXI RANK (Destination) -GPCOJ(JCTA)3103(1206171001RW00058624)START ERIC STREET (C/O ERIC ST AND MAIN ST), CONTINUE GRIFFITH ROAD, TURN LEFT HAMILTON STREET, TURN LEFT RUBEN AVENUE, TURN RIGHT STEYTLER ROAD, TURN LEFT FUEL ROAD, CONTINUE HARMONY STREET, TURN RIGHT PORTLAND AVENUE, CONTINUE HIGH STREET, CONTINUE BARTLETT ROAD, TURN RIGHT QUEENS ROAD, CONTINUE BREE STREET, TURN RIGHT KRUIS STREET, TURN RIGHT JEPPE STREET, TURN RIGHT SAUER STREET, END (C/O SAUER ST AND PIM STREET)
- 7.1.1.5. Waterval Estate (Northcliff) (Origin), JOHANNESBURG METRO MALL TAXI RANK (Destination) -GPCOJ(JCTA)3103.A1(1206171001RW00058625)START ERIC STREET (C/O ERIC ST AND MAIN ST), CONTINUE GRIFFITH ROAD, TURN LEFT HAMILTON STREET, TURN LEFT RUBEN AVENUE, TURN RIGHT STEYTLER ROAD, TURN LEFT FUEL ROAD, CONTINUE HARMONY STREET, TURN RIGHT PORTLAND AVENUE, CONTINUE HIGH STREET, CONTINUE BARTLETT ROAD, TURN RIGHT QUEENS ROAD, CONTINUE BREE STREET, TURN LEFT END STREET, TURN RIGHT ROCKEY STREET, CONTINUE ERROR STREET, TURN RIGHT SIVEWRIGHT AVENUE, TURN RIGHT CHARLES STREET, CONTINUE MOSELEY STREET, TURN RIGHT END STREET, TURN LEFT JEPPE STREET, TURN RIGHT SAUER STREET, END (C/O SAUER ST AND PIM ST)

RETURN ROUTE

START PIM STREET, TURN RIGHT SIMMONDS STREET, TURN LEFT BREE STREET, TURN LEFT END STREET, TURN RIGHT ROCKEY STREET, CONTINUE ERROR STREET, TURN RIGHT SIVEWRIGHT AVENUE, TURN RIGHT CHARLES STREET, CONTINUE MOSELEY STREET, TURN RIGHT END STREET, TURN LEFT JEPPE STREET, CONTINUE MINNAAR STREET, TURN RIGHT MALHERBE STREET, TURN LEFT BREE STREET, CONTINUE QUEENS ROAD, TURN LEFT BARTLETT ROAD, CONTINUE HIGH STREET, CONTINUE PORTLAND AVENUE, TURN LEFT HARMONY STREET, CONTINUE FUEL ROAD, TURN RIGHT STEYTLER ROAD, TURN LEFT RUBEN AVENUE, TURN RIGHT HAMILTON STREET, TURN RIGHT GRIFFITH ROAD, CONTINUE ERIC STREET, END (C/O ERIC ST AND MAIN ST)

7.1.1.6. Delarey (Northcliff) (Origin), JOHANNESBURG METRO MALL TAXI RANK (Destination) -GPCOJ(JCTA)3104(1205F91001RW00058626)START EAST ON ONTDEKKERS ROAD (C/O ONTDEKKERS RD AND SIXTH ST), CONTINUE EAST ON MAIN ROAD, CONTINUE EAST ON PORTLAND AVENUE, CONTINUE EAST ON HIGH STREET, CONTINUE EAST ON BARTLETT ROAD, TURN RIGHT SOUTH ON QUEENS ROAD, CONTINUE EAST ON BREE STREET, TURN RIGHT SOUTH ON KRUIS STREET, TURN RIGHT WEST ON JEPPE STREET, TURN RIGHT NORTH ON SAUER STREET, END (C/O SAUER ST AND PIM ST)

RETURN ROUTE

START EAST ON PIM STREET (C/O SAUER ST AND PIM ST), TURN RIGHT SOUTH ON SIMMONDS STREET, TURN RIGHT WEST ON JEPPE STREET, CONTINUE WEST ON MINNAAR STREET, TURN RIGHT NORTH ON

MALHERBE STREET, TURN LEFT WEST ON BREE STREET, CONTINUE WEST ON QUEENS ROAD, TURN LEFT WEST ON BARTLETT ROAD, CONTINUE WEST ON HIGH STREET, CONTINUE WEST ON PORTLAND AVENUE, CONTINUE WEST ON MAIN ROAD, CONTINUE WEST ON ONTDEKKERS ROAD, END (C/O ONTDEKKERS RD AND SIXTH ST)

7.1.1.7. Delarey (Northcliff) (Origin), JOHANNESBURG METRO MALL TAXI RANK (Destination) -

GPCOJ(JCTA)3104.A1(1205F91001RW00058627)START ONTDEKKERS ROAD (C/O ONTDEKKERS RD AND SIXTH ST), CONTINUE MAIN ROAD, CONTINUE MAIN ROAD, CONTINUE PORTLAND AVENUE, CONTINUE HIGH STREET, CONTINUE BARTLETT ROAD, TURN RIGHT QUEENS ROAD, TURN LEFT QUEENS ROAD, CONTINUE BREE STREET , CONTINUE BREE STREET , TURN LEFT END STREET, TURN RIGHT ROCKEY STREET, CONTINUE ERROR STREET, TURN RIGHT SIVEWRIGHT AVENUE, TURN RIGHT CHARLES STREET, CONTINUE MOSELEY STREET, TURN RIGHT END STREET, TURN LEFT JEPPE STREET, TURN RIGHT SAUER STREET, END SAUER STREET (C/O SAUER ST AND PIM ST)

RETURN ROUTE

START PIM STREET (C/O PIM ST AND SAUER ST), TURN RIGHT SIMMONDS STREET, TURN LEFT BREE STREET, TURN LEFT END STREET, TURN RIGHT ROCKEY STREET, CONTINUE ERROR STREET, TURN RIGHT SIVEWRIGHT AVENUE, TURN RIGHT CHARLES STREET, CONTINUE MOSELEY STREET, TURN RIGHT END STREET, TURN LEFT JEPPE STREET, CONTINUE JEPPE STREET, CONTINUE MINNAAR STREET, TURN RIGHT MALHERBE STREET, TURN LEFT BREE STREET, CONTINUE QUEENS ROAD, TURN RIGHT QUEENS ROAD, TURN LEFT BARTLETT ROAD, CONTINUE HIGH STREET, CONTINUE PORTLAND AVENUE, CONTINUE MAIN ROAD, CONTINUE MAIN ROAD, CONTINUE ONTDEKKERS ROAD, END ONTDEKKERS ROAD (C/O ONTDEKKERS RD AND SIXTH ST)

7.1.1.8. Claremont (Northcliff) (Origin), JOHANNESBURG METRO MALL TAXI RANK (Destination) -GPCOJ(JCTA)3105(12060X1001RW00058628)START WEST ON KEISKAMMA ROAD (C/O KEISKAMMA RD AND ROSE ST), TURN RIGHT NORTH ON ANTOINETTE STREET, TURN LEFT WEST ON PRINCESS ROAD, TURN LEFT SOUTH ON HOPE STREET, TURN RIGHT WEST ON PLATEAU DRIVE, TURN RIGHT EAST ON MAIN ROAD, CONTINUE EAST ON PORTLAND AVENUE, CONTINUE EAST ON HIGH STREET, CONTINUE EAST ON BARTLETT ROAD, TURN RIGHT SOUTH ON BATTERY STREET, TURN LEFT EAST ON QUEENS ROAD, CONTINUE EAST ON BREE STREET, TURN RIGHT SOUTH ON KRUIS STREET, TURN RIGHT WEST ON JEPPE STREET, TURN RIGHT NORTH ON SAUER STREET, END SAUER STREET (C/O SAUER ST AND PIM ST)

RETURN ROUTE

START PIM STREET (C/O PIM ST AND SAUER ST), TURN RIGHT SOUTH ON SIMMONDS STREET, TURN RIGHT WEST ON JEPPE STREET, CONTINUE WEST ON MINNAAR STREET, TURN RIGHT NORTH ON MALHERBE STREET, TURN LEFT WEST ON BREE STREET, CONTINUE WEST ON QUEENS ROAD, TURN RIGHT NORTH ON BATTERY STREET, TURN LEFT WEST ON BARTLETT ROAD, CONTINUE WEST ON HIGH STREET, CONTINUE WEST ON PORTLAND AVENUE, CONTINUE WEST ON MAIN ROAD, TURN LEFT SOUTH ON PLATEAU DRIVE, TURN LEFT NORTH ON HOPE STREET, TURN RIGHT EAST ON PRINCESS ROAD, TURN RIGHT SOUTH ON ANTOINETTE STREET, TURN LEFT EAST ON KEISKAMMA ROAD, END KEISKAMMA ROAD (KEISKAMMA RD AND ROSE ST)

7.1.1.9. Claremont (Northcliff) (Origin), JOHANNESBURG METRO MALL TAXI RANK (Destination) -GPCOJ(JCTA)3105.A1(12060X1001RW00058629)START KEISKAMMA ROAD (C/O KEISKAMMA RD AND ROSE ST), TURN RIGHT ANTOINETTE STREET, TURN LEFT PRINCESS ROAD, TURN LEFT HOPE STREET, TURN RIGHT PLATEAU DRIVE, TURN RIGHT PLATEAU DRIVE, TURN RIGHT MAIN ROAD, CONTINUE MAIN ROAD, CONTINUE PORTLAND AVENUE, CONTINUE HIGH STREET, CONTINUE BARTLETT ROAD, TURN RIGHT QUEENS ROAD, TURN LEFT QUEENS ROAD, CONTINUE BREE STREET, CONTINUE BREE STREET, TURN LEFT END STREET, TURN RIGHT ROCKEY STREET, CONTINUE ERROR STREET, TURN RIGHT SIVEWRIGHT AVENUE, TURN RIGHT CHARLES STREET, CONTINUE MOSELEY STREET, TURN RIGHT END STREET, TURN LEFT JEPPE STREET, TURN RIGHT SAUER STREET, END SAUER STREET (C/O SAUER ST AND PIM ST)

RETURN ROUTE

START PIM STREET (C/O PIM ST AND SAUER ST), TURN RIGHT SIMMONDS STREET, TURN LEFT BREE STREET, TURN LEFT END STREET, TURN RIGHT ROCKEY STREET, CONTINUE ERROR STREET, TURN RIGHT SIVEWRIGHT AVENUE, TURN RIGHT CHARLES STREET, CONTINUE MOSELEY STREET, TURN RIGHT END STREET, TURN LEFT JEPPE STREET, CONTINUE MINNAAR STREET, TURN RIGHT MALHERBE STREET, TURN LEFT BREE STREET, CONTINUE QUEENS ROAD, TURN RIGHT QUEENS ROAD, TURN LEFT BARTLETT ROAD, CONTINUE HIGH STREET, CONTINUE PORTLAND AVENUE, CONTINUE MAIN ROAD, CONTINUE MAIN ROAD, TURN LEFT PLATEAU DRIVE, TURN LEFT PLATEAU DRIVE, TURN LEFT HOPE STREET, TURN RIGHT PRINCESS ROAD, TURN RIGHT ANTOINETTE STREET, TURN LEFT KEISKAMMA ROAD, END KEISKAMMA ROAD (KEISKAMMA RD AND ROSE ST)

7.1.1.1 Westbury (Northcliff) (Origin), JOHANNESBURG METRO MALL TAXI RANK (Destination) -

GPCOJ(JCTA)3106(1205FJ1001RW00058630)START ERIC STREET (C/O ÈRIC ST AND MAIN RD), CONTINUE EAST ON HARMONY STREET, TURN RIGHT EAST ON PORTLAND AVENUE, CONTINUE EAST ON HIGH STREET, CONTINUE EAST ON BARTLETT ROAD, TURN RIGHT SOUTH ON BATTERY STREET, TURN LEFT EAST ON QUEENS ROAD, CONTINUE EAST ON BREE STREET, TURN RIGHT SOUTH ON KRUIS STREET, TURN RIGHT WEST ON JEPPE STREET, TURN RIGHT NORTH ON SAUER STREET, END (C/O SAUER ST AND PIM ST) RETURN ROUTE

START WEST ON PIM STREET (C/O SAUER ST AND PIM ST), TURN LEFT SOUTH ON BECKER STREET, TURN RIGHT WEST ON JEPPE STREET, TURN RIGHT NORTH ON QUINN STREET, TURN LEFT WEST ON BREE STREET, CONTINUE WEST ON QUEENS ROAD, TURN RIGHT NORTH ON BATTERY STREET, TURN LEFT WEST ON BARTLETT ROAD, CONTINUE WEST ON HIGH STREET, CONTINUE WEST ON PORTLAND AVENUE, TURN LEFT WEST ON HARMONY STREET, CONTINUE WEST ON FUEL ROAD, TURN RIGHT NORTH ON KRETZSCHMAR STREET, TURN RIGHT NORTH ON DU PLESSIS STREET, TURN LEFT WEST ON MACMILLAN STREET, TURN LEFT SOUTH ON DOWLING AVENUE, TURN RIGHT WEST ON STRYLLER ROAD, TURN LEFT WEST ON GRIFFITH ROAD, TURN LEFT EAST ON HAMILTON STREET, TURN LEFT NORTH ON CROESUS AVENUE, TURN RIGHT EAST ON STEYTLER ROAD, END (C/O ERIC ST AND MAIN RD)

7.1.1.1 Westbury (Northcliff) (Origin), JOHANNESBURG METRO MALL TAXI RANK (Destination) -

GPCOJ(JCTA)3106.A1(1205FJ1001RW00058631)START ERIC STREET (C/O ERIC ST AND MAIN RD), CONTINUE GRIFFITH ROAD, TURN LEFT HAMILTON STREET, TURN LEFT RUBEN AVENUE, TURN RIGHT STEYTLER STREET, TURN LEFT FUEL ROAD, CONTINUE HARMONY STREET, CONTINUE PORTLAND AVENUE, CONTINUE HIGH STREET, CONTINUE BARTLETT ROAD, TURN RIGHT QUEENS ROAD, TURN LEFT QUEENS ROAD, CONTINUE BREE STREET, CONTINUE BREE STREET, TURN LEFT END STREET, TURN RIGHT ROCKEY STREET, CONTINUE ERROR STREET, TURN RIGHT SIVEWRIGHT AVENUE, TURN RIGHT CHARLES STREET, CONTINUE MOSELEY STREET, TURN RIGHT END STREET, TURN LEFT JEPPE STREET, TURN RIGHT SAUER STREET, END SAUER STREET (C/O SAUER ST AND PIM ST)

RETURN ROUTE

START SOUTH ON WEST STREET, TURN LEFT BREE STREET, TURN LEFT END STREET, TURN RIGHT ROCKEY STREET, CONTINUE ERROR STREET, TURN RIGHT SIVEWRIGHT AVENUE, TURN RIGHT CHARLES STREET, CONTINUE MOSELEY STREET, TURN RIGHT END STREET, TURN LEFT JEPPE STREET, CONTINUE WEST ON JEPPE STREET, CONTINUE WEST ON MINNAAR STREET, TURN RIGHT NORTH ON MALHERBE STREET, TURN LEFT WEST ON BREE STREET, CONTINUE WEST ON QUEENS ROAD, TURN LEFT WEST ON BARTLETT ROAD, CONTINUE WEST ON HIGH STREET, CONTINUE WEST ON PORTLAND AVENUE, TURN LEFT WEST ON HARMONY STREET, CONTINUE WEST ON FUEL ROAD, TURN RIGHT NORTH ON STEYTLER ROAD, TURN LEFT SOUTH ON RUBEN AVENUE, TURN RIGHT WEST ON HAMILTON STREET, TURN RIGHT NORTH ON GRIFFITH ROAD, CONTINUE NORTH ON ERIC STREET

7.1.1.1 JOHANNESBURG METRO MALL TAXI RANK (Origin), BRAAMFONTEIN INFORMAL TAXI RANK (Destination) -GPCOJ(JCTA)3107(1001RW10022500058632)START WEST ON PIM STREET (C/O PIM ST AND SAUER ST), TURN LEFT SOUTH ON WEST STREET, TURN LEFT EAST ON BREE STREET, TURN LEFT NORTH ON RISSIK STREET, TURN LEFT WEST ON DE KORTE STREET,

RETURN ROUTE

TURN LEFT SOUTH ON STATION STREET, TURN LEFT EAST ON SMIT STREET, TURN RIGHT SOUTH ON BICCARD STREET, CONTINUE SOUTH ON SIMMONDS STREET, TURN RIGHT WEST ON PIM STREET, END (C/O PIM ST AND SAUER ST)

7.1.1.1 HELEN JOSEPH HOSPITAL TAXI RANK (Origin), DEVILLE - DU TOIT (Destination) -

GPCOJ(JCTA)3108(1001XB1A4H1200058633)START PERTH ROAD (C/O PERTH RD AND UNKNOWN ST.), TURN LEFT PORTLAND AVENUE, CONTINUE HIGH STREET, TURN RIGHT INGELBY STREET, TURN LEFT POMEROY AVENUE, CONTINUE PROSERPINE ROAD, TURN RIGHT ST JEROME AVENUE, TURN LEFT PAARLSHOOP, TURN RIGHT PAARLSHOOP ROAD, CONTINUE DEVILLE STREET, END DEVILLE STREET (C/O DEVILLE ST. AND DU TOIT ST.)

RETURN ROUTE

START DEVILLE STREET (C/O DEVILLE ST. AND DU TOIT ST.), TURN LEFT PAARLSHOOP ROAD, TURN LEFT ST JEROME AVENUE, TURN LEFT PROSERPINE ROAD, CONTINUE POMEROY AVENUE, TURN RIGHT INGELBY STREET, TURN LEFT HIGH STREET, CONTINUE PORTLAND AVENUE, TURN RIGHT PERTH ROAD, END PERTH ROAD (C/O PERTH RD AND UNKNOWN ST.)

7.1.1.1 HELEN JOSEPH HOSPITAL TAXI RANK (Origin), JOHANNESBURG METRO MALL TAXI RANK (Destination) -GPCOJ(JCTA)3109.A1(1001XB1001RW00119201)START PERTH ROAD, TURN LEFT PORTLAND AVENUE, CONTINUE HIGH STREET, CONTINUE BARTLETT ROAD, TURN RIGHT QUEENS ROAD, TURN LEFT QUEENS ROAD, CONTINUE BREE STREET, CONTINUE BREE STREET, TURN LEFT END STREET, TURN RIGHT ROCKEY STREET, CONTINUE ERROR STREET, TURN RIGHT SIVEWRIGHT AVENUE, TURN RIGHT CHARLES STREET, CONTINUE MOSELEY STREET, TURN RIGHT END STREET, TURN LEFT JEPPE STREET, TURN RIGHT SAUER STREET, END SAUER STREET (C/O SAUER ST AND PIM ST)

RETURN ROUTE

START PIM STREET (C/O PIM ST AND SAUER ST), TURN RIGHT SIMMONDS STREET, TURN LEFT BREE STREET, TURN LEFT END STREET, TURN RIGHT ROCKEY STREET, CONTINUE ERROR STREET, TURN RIGHT SIVEWRIGHT AVENUE, TURN RIGHT CHARLES STREET, CONTINUE MOSELEY STREET, TURN RIGHT END STREET, TURN LEFT JEPPE STREET, CONTINUE JEPPE STREET, CONTINUE WEST ON MINNAAR STREET, TURN RIGHT NORTH ON MALHERBE STREET, TURN LEFT WEST ON BREE STREET, CONTINUE WEST ON QUEENS ROAD, TURN LEFT WEST ON BARTLETT ROAD, CONTINUE WEST ON HIGH STREET, CONTINUE WEST ON PORTLAND AVENUE, TURN RIGHT EAST ON PERTH ROAD, END PERTH RD.

7.1.1.1 HELEN JOSEPH HOSPITAL TAXI RANK (Origin), JOHANNESBURG METRO MALL TAXI RANK (Destination) -GPCOJ(JCTA)3109(1001XB1001RW00119202)START PERTH ROAD, TURN LEFT EAST ON PORTLAND AVENUE, CONTINUE EAST ON HIGH STREET, CONTINUE EAST ON BARTLETT ROAD, TURN RIGHT SOUTH ON BATTERY STREET, TURN LEFT EAST ON QUEENS ROAD, CONTINUE EAST ON BREE STREET, TURN RIGHT SOUTH ON KRUIS STREET, TURN RIGHT WEST ON JEPPE STREET, TURN RIGHT NORTH ON SAUER STREET, END SAUER STREET (C/O SAUER ST AND PIM ST)

RETURN ROUTE

START EAST ON PIM STREET (C/O SAUER ST AND PIM ST), TURN RIGHT SOUTH ON SIMMONDS STREET, TURN RIGHT WEST ON JEPPE STREET, CONTINUE WEST ON MINNAAR STREET, TURN RIGHT NORTH ON MALHERBE STREET, TURN LEFT WEST ON BREE STREET, CONTINUE WEST ON QUEENS ROAD, TURN RIGHT NORTH ON BATTERY STREET, TURN LEFT WEST ON BARTLETT ROAD, CONTINUE WEST ON HIGH STREET, CONTINUE WEST ON PORTLAND AVENUE, TURN RIGHT EAST ON PERTH ROAD, END PERTH RD.

7.1.1.1 HAMILTON - HARMONY (Origin), JOHANNESBURG METRO MALL TAXI RANK (Destination) -

GPCOJ(JCTA)3111(1A4D6L1001RW00119203)START HAMILTON STREET (C/O HAMILTON ST AND HARMONY ST), TURN RIGHT NORTH ON MOLTENO STREET, CONTINUE NORTH ON DORDRECHT STREET, TURN LEFT WEST ON GLENCAIRN STREET, TURN RIGHT NORTH ON OUDTSHOORN STREET, TURN RIGHT EAST ON FUEL ROAD, CONTINUE EAST ON HARMONY STREET, TURN RIGHT EAST ON PORTLAND AVENUE, CONTINUE EAST ON HIGH STREET, CONTINUE EAST ON BARTLETT ROAD, TURN RIGHT SOUTH ON BATTERY STREET, TURN LEFT EAST ON QUEENS ROAD, CONTINUE EAST ON BREE STREET, TURN RIGHT SOUTH ON KRUIS STREET, TURN RIGHT WEST ON JEPPE STREET, TURN RIGHT NORTH ON SAUER STREET, END SAUER STREET (C/O SAUER ST AND PIM ST)

RETURN ROUTE

START EAST ON PIM STREET (C/O SAUER ST AND PIM ST), TURN RIGHT SOUTH ON SIMMONDS STREET, TURN RIGHT WEST ON JEPPE STREET, CONTINUE WEST ON MINNAAR STREET, TURN RIGHT NORTH ON MALHERBE STREET, TURN LEFT WEST ON BREE STREET, CONTINUE WEST ON QUEENS ROAD, TURN RIGHT NORTH ON BATTERY STREET, TURN LEFT WEST ON BARTLETT ROAD, CONTINUE WEST ON HIGH STREET, CONTINUE WEST ON PORTLAND AVENUE, TURN LEFT WEST ON HARMONY STREET, CONTINUE WEST ON FUEL ROAD, TURN LEFT SOUTH ON OUDTSHOORN STREET, TURN LEFT EAST ON GLENCAIRN STREET, TURN RIGHT SOUTH ON DORDRECHT STREET, CONTINUE SOUTH ON MOLTENO STREET, TURN LEFT EAST ON HAMILTON STREET, END (C/O HAMILTON ST AND HARMONY ST

7.1.1.1 HAMILTON - HARMONY (Origin), JOHANNESBURG METRO MALL TAXI RANK (Destination) -

GPCOJ(JCTA)3111.A1(1A4D6L1001RW00119204)START HAMILTON STREET (C/O HAMILTON ST AND HARMONY ST), TURN RIGHT MOLTENO STREET, TURN LEFT DORDRECHT STREET, TURN LEFT GLENCAIRN STREET, TURN RIGHT OUDTSHOORN STREET, TURN RIGHT FUEL ROAD, CONTINUE HARMONY, TURN RIGHT PORTLAND AVENUE, CONTINUE HIGH STREET, CONTINUE BARTLETT ROAD, TURN RIGHT QUEENS ROAD, TURN LEFT QUEENS ROAD, CONTINUE BREE STREET, CONTINUE BREE STREET, TURN LEFT END STREET, TURN RIGHT ROCKEY STREET, CONTINUE BREE STREET, TURN RIGHT AVENUE, TURN RIGHT CHARLES STREET, CONTINUE MOSELEY STREET, TURN RIGHT END STREET, TURN LEFT JEPPE STREET, TURN RIGHT SAUER STREET, END SAUER STREET (C/O SAUER ST AND PIM ST)

RETURN ROUTE

START EAST ON PIM STREET (C/O SAUER ST AND PIM ST), TURN RIGHT SOUTH ON SIMMONDS STREET, TURN LEFT EAST ON BREE STREET, TURN LEFT NORTH ON END STREET, TURN RIGHT EAST ON ROCKEY STREET, CONTINUE EAST ON ERROR STREET, TURN RIGHT SOUTH ON SIVEWRIGHT AVENUE, TURN RIGHT WEST ON CHARLES STREET, CONTINUE WEST ON MOSELEY STREET, TURN RIGHT NORTH ON END STREET, TURN LEFT WEST ON JEPPE STREET, CONTINUE WEST ON MINNAAR STREET, TURN RIGHT NORTH ON MALHERBE STREET, TURN LEFT WEST ON BREE STREET, CONTINUE WEST ON BREE STREET, CONTINUE WEST ON PORTLAND AVENUE, TURN LEFT WEST ON BARTLETT ROAD, CONTINUE WEST ON HIGH STREET, CONTINUE WEST ON PORTLAND AVENUE, TURN LEFT WEST ON HARMONY STREET, TURN LEFT SOUTH ON OUDTSHOORN STREET, TURN LEFT EAST ON GLENCAIRN STREET, TURN RIGHT SOUTH ON DORDRECHT STREET, CONTINUE SOUTH ON MOLTENO STREET, TURN LEFT EAST ON HAMILTON STREET, END (C/O HAMILTON ST AND HARMONY ST)

7.1.1.1 Greymont (Northcliff) (Origin), JOHANNESBURG METRO MALL TAXI RANK (Destination) -GPCOJ(JCTA)3112(1206111001RW00119205)FROM GREYMONT SPAR TAXI RANK, TURN LEFT INTO BERGBRON DRIVE, TURN RIGHT INTO WASHINGTON DRIVE, TURN LEFT INTO COLUMBIA DRIVE, TURN RIGHT INTO ROCKCLIFF, PROCEED INTO 5TH AVENUE, TURN RIGHT INTO 9TH AVENUE, TURN LEFT INTO WEST AVENUE, TURN RIGHT INTO LONG ROAD, TURN LEFT INTO MEYER ROAD, PROCEED INTO JOHANNES ROAD, TURN RIGHT INTO CORONATION ROAD, PROCEED INTO EDWARD ROAD, PROCEED INTO TRIOMF SHOPPING CENTER, OFFLOAD AND LOAD, PROCEED INTO THORNTON ROAD, PROCEED INTO LEWES ROAD, TURN RIGHT INTO PERTH ROAD, TURN LEFT INTO ACADEME ROAD, TURN RIGHT INTO STUDENTE DRIVE, TURN LEFT INTO HUNTLEY, TURN LEFT INTO ACADEME ROAD, TURN RIGHT INTO STUDENTE DRIVE, TURN LEFT INTO HUNTLEY, TURN LEFT INTO ANBLOM STREET, TURN RIGHT INTO KRAUSE STREET, TURN LEFT INTO GOUSBLOM STREET, TURN RIGHT INTO AANBLOM STREET, TURN RIGHT INTO KRAUSE STREET, TURN LEFT INTO 8TH STREET, TURN RIGHT INTO DELAREY STREET, PROCEED INTO CARR STREET, TURN RIGHT INTO

BURGERSDORP ROAD, TURN LEFT INTO BREE STREET, PROCEED AND TURN RIGHT INTO JEPPE STREET, TURN RIGHT INTO SAUER STREET, TURN RIGHT INTO BREE STREET, PROCEED INTO JOHANNESBURG METRO MALL TAXI RANK, OFFLOAD AND LOAD.

RETURN USING SAME ROUTE

1) AOGPGP0111551 2) MS Sibisi 6505035544081 0	 1679 IVORY PARK, B.O BOX 4476, MIDRAND HALF WAY HOUSE, 1685 Ivory Park Taxi Association
4) LGPGP0121393 Replacement of Vehicle	5) 1 x 15 (Seating)
6)	Gazette Number: INCR/DECR 039 (21 Jun 2012)
7.1.) Proposed List of Routes	
7.1.1.) Minibus taxi-type service	
MAIN TAXI RANK (Destination) - GPCOJ(IPTA)2519(TAXI RANK) LOAD, TURN LEFT INTO 29 SEPTEMBI MODDERFONTEIN ROAD M38, TURN LEFT INTO D INTO GRAND CENTRAL BLVD, TURN LEFT INTO M DROP OFF AND LOAD.	ANK) EXTENSION 3 KOPANONG TAXI RANK (Origin), MIDRAND (1001MV1001KO00120830)FROM IVORY PARK 2 (MTHONJENI ER STREET,TURN LEFT INTO K111,TURN RIGHT INTO ALE ROAD,PROCEED AND JOIN CHURCH STREET,TURN LEFT ARKET STREET,TURN RIGHT INTO MIDRAND TAXI RANK NTIL K111, TURN RIGHT INTO BOSHOFF, TURN LEFT INTO RY PARK 2 (MTHONJENI TAXI RANK).

1) AOGPGP0111605 2) NN TSHABALALA 4907140646086	3) PO BOX 139, SEBOKENG, VEREENIGING, 1981
0	VAAL WITWATERSRAND TAXI ASSOCIATION
 LGPGP0129311 Replacement of Vehicle 6) 	5) 1 x 21 (Seating) Gazette Number: INCR/DECR 039 (21 Jun 2012)

- 7.1.) Proposed List of Routes
- 7.1.1.) Minibus taxi-type service
- 7.1.1.1 MASENKENG ZONE 7 TEMPORARY ALLOCATED TAXI RANK (Origin), WESTGATE SHOPPING MALL MAIN TAXI RANK (Destination) - GPSDMVWTA1913A(1001JL1001GC10051252)FROM MASENKENG ZONE 7 TEMPORARY ALLOCATED TAXI RANK LOAD TURN LEFT INTO SELBOURNE STREET, JOIN JOHAN VAN DER MERWE STREET TURN LEFT INTO SEBE STREET AND TURN RIGHT INTO ROSE AVENUE TURN LEFT INTO R82 JOHANNESBURG ROAD AT WALKERVILLE DROP OFF PROCEED AT JACKSONS PARK DROP OFF PROCEED STRAIGHT TILL TURN LEFT INTO SOUTH-GATE MALL DROP OFF JOIN M1 NORTH OFF RAMP INTO BOOYSENS ROAD JOIN SAUER STREET TURN RIGHT INTO PLEIN STREET TURN RIGHT INTO WANDERERS STREET DROP OFF AND LOAD TURN RIGHT INTO JEPPE STREET PROCEED STRAIGHT DOWN AND TURN LEFT INTO WEST STREEET AND TURN RIGHT INTO JOHANNESBURG WESTGATE TAXI RANK DROP OFF AND LOAD AND RETURN BACK AND TURN RIGHT INTO HALL STREET TURN RIGHT INTO TRUMP STREET TURN RIGHT INTO SELBY STREET TURN LEFT INTO M1 SOUTH AND JOIN R82 BACK THE SAME ROUTE TO MASENKENG ZONE 7 TEMPORARY ALLOCATED TAXI RANK.
- 7.1.1.2. MASENKENG ZONE 7 TEMPORARY ALLOCATED TAXI RANK (Origin), WESTGATE SHOPPING MALL MAIN TAXI RANK (Destination) - GPSDMVWTA1913(1001JL1001GC10051253)FROM MASENKENG ZONE 7 TEMPORARY ALLOCATED TAXI RANK LOAD TURN LEFT INTO SELBOURNE STREET, TURN RIGHT INTO MOSHOESHOE ROAD TURN LEFT INTO EASTERN ROAD TURN RIGHT INTO GOLDEN HIGHWAY R553 DROP OFF AND LOAD. ALONG THE ROUTE DROP OFF AND LOAD UNTIL EVATON WEST, GRACELAND DROP OFF ORANGE FARM DROP OFF DRIEZIEK DROP OFF TURN RIGHT INTO MEYERTON ROAD DROP OFF, TURN LEFT INTO R82 JOHANNESBURG ROAD AT JACKSONS PARK DROP OFF PROCEED STRAIGHT TILL TURN LEFT INTO SOUTH-GATE MALL DROP OFF JOIN M1 NORTH OFF RAMP AT M2 CITY BY-PASS SELBY DROP OFF TURN LEFT INTO SAUER STREET TURN RIGHT INTO PLEIN STREET TURN RIGHT INTO WANDERERS STREET DROP OFF AND LOAD TURN RIGHT INTO JEPPE STREET PROCEED STRAIGHT DOWN AND TURN LEFT INTO WEST STREET AND TURN RIGHT INTO JOHANNESBURG WESTGATE TAXI RANK DROP OFF AND LOAD AND RETURN BACK AND TURN RIGHT INTO HALL STREET TURN RIGHT INTO TRUMP STREET TURN RIGHT INTO SELBY TURN LEFT INTO M1 SOUTH AND JOIN R82 BACK THE SAME ROUTE TO MASENKENG ZONE 7 TEMPORARY ALLOCATED TAXI RANK.

1) AOGPGP0111636 2) CK973285723

- 3) PO BOX 430, LENASIA, JOHANNESBURG, 1820 Lenasia United Taxi Association
- 4) LGPGP0155785 Replacement of Vehicle6)
- 5) 1 x 21 (Seating) Gazette Number: INCR/DECR 039 (21 Jun 2012)

- 7.1.) Proposed List of Routes
- 7.1.1.) Minibus taxi-type service
- 7.1.1.1. LENASIA MAIN TAXI RANK (Origin), Eikenhof (Johannesburg South) (Destination) -GPCOJ(LUTA)5108(1001SA12059400058446)FROM LENASIA TAXI RANK, ON ROSE AVENUE AND STATION STREET, TURN LEFT INTO ROSE AVENUE, TURN RIGHT INTO NIRVANA DRIVE EAST, PROCEED INTO R554, PROCEED ACROSS VEREENIGING ROAD, TURN LEFT INTO PEGGY VERA ROAD, U-TURN AT LIDO HOTEL, TURN LEFT INTO KLIPRIVIER ROAD R550, PROCEED TO EIKENHOF SHOPPING CENTER, DROP OFF AND LOAD

RETURN ROUTE

FROM EIKENHOF SHOPPING CENTER ON KLIPRIVIER ROAD, TURN LEFT INTO R554, PROCEED ACROSS VEREENIGING ROAD, PROCEED INTO NIRVANA DRIVE EAST, TURN LEFT INTO ROSE AVENUE, PROCEED INTO LENASIA TAXI RANK CORNER OF ROSE AVENUE AND STATION STREET, DROP OFF AND LOAD.

7.1.1.2. LENASIA TAXI RANK (Origin), Loveday Str A (Loveday & Commissioner) (Destination) -

GPCOJ(LUTA)5105.A3(10021P1000F500058443)START ROSE AVENUE, TURN RIGHT PROTEA AVENUE, TURN RIGHT NEW STREET, TURN LEFT BANGALORE DRIVE, CONTINUE BANGALORE STREET, CONTINUE CAPELLA STREET, TURN RIGHT CORONA STREET, TURN RIGHT SAGITTARIUS STREET, TURN LEFT CYGNUS STREET, TURN RIGHT SCORPIO STREET, TURN RIGHT ARCTURUS STREET, TURN RIGHT VOLTA STREET, CONTINUE ARCTURUS STREET, CONTINUE VOLTA STREET, TURN RIGHT KLIPSPRUIT VALLEY ROAD, TURN RIGHT N12 OFF RAMP, CONTINUE N12 MOROKA BYPASS FREEWAY, CONTINUE N12 MOROKA BYPASS MAIN ROUTE, TURN LEFT N1 NATIONAL FREEWAY, CONTINUE N1 OFF RAMP TO N12 OFF RAMP, CONTINUE N12 SOUTHERN BYPASS FREEWAY, CONTINUE M1 ON RAMP, CONTINUE M1 FREEWAY, SHARP RIGHT M2 (EAST) OFF RAMP, CONTINUE WEST STREET, TURN RIGHT MARKET STREET, TURN RIGHT SIEMERT ROAD, TURN RIGHT COMMISSIONER STREET, TURN RIGHT RISSIK STREET, TURN LEFT DE KORTE STREET, TURN LEFT BERTHA STREET, CONTINUE QUEEN ELIZABETH, CONTINUE STREET, TURN LEFT MARKET STREET, TURN RIGHT SIEMERT ROAD, TURN RIGHT COMMISSIONER STREET, TURN LEFT MARKET STREET, TURN RIGHT SIEMERT ROAD, TURN RIGHT COMMISSIONER STREET, TURN LEFT MARKET STREET, TURN

7.1.1.3. LENASIA TAXI RANK (Origin), LENASIA TAXI RANK (Destination) -

GPCOJ(LUTA)5102(10021P10021P00058435)START ROSE AVÉNUE (C/O ROSE AVE AND STATION PLACE), TURN RIGHT PROTEA AVENUE, TURN RIGHT NEW STREET, TURN LEFT BANGALORE DRIVE, CONTINUE BANGALORE STREET, CONTINUE CAPELLA STREET, TURN RIGHT CORONA STREET, TURN RIGHT SAGITTARIUS STREET, TURN LEFT CYGNUS STREET, TURN RIGHT SCORPIO STREET, TURN RIGHT SEINE STREET, TURN RIGHT ARCTURUS STREET, TURN RIGHT VOLTA STREET, CONTINUE ARCTURUS STREET, CONTINUE VOLTA STREET, TURN RIGHT VOLTA STREET, CONTINUE ARCTURUS STREET, CONTINUE VOLTA STREET, TURN RIGHT KLIPSPRUIT VALLEY ROAD, TURN LEFT BANGALORE STREET, CONTINUE BANGALORE DRIVE, TURN RIGHT NEW STREET, TURN LEFT PROTEA AVENUE, TURN LEFT ROSE AVENUE (C/O ROSE AVE AND STATION PLACE)

- 7.1.1.4. LENASIA TAXI RANK (Origin), LENASIA TAXI RANK (Destination) -GPCOJ(LUTA)5102.A1(10021P10021P00058436)5102.A1 START ROSE AVENUE (C/O ROSE AVE AND STATION PLACE), TURN LEFT NIRVANA (R554) DRIVE, TURN RIGHT DIMPLE STREET, TURN RIGHT DIMPLE, CONTINUE JEWEL, CONTINUE HELIODOR, CONTINUE PROTEA, CONTINUE PROTEA AVENUE, TURN LEFT ROSE AVENUE (C/O ROSE AVE AND STATION PLACE)DROP OFF AND LOAD
- 7.1.1.5. LENASIA TAXI RANK (Origin), LENASIA TAXI RANK (Destination) -GPCOJ(LUTA)5102.A2(10021P10021P00058437)5102.A2 START ROSE AVENUE (C/O ROSE AVE AND STATION PLACE), TURN RIGHT GEMSBOK STREET, TURN LEFT HYDRANGEA AVENUE, TURN RIGHT FLAMINGO STREET, TURN LEFT AGRA STREET, TURN RIGHT HYDRANGEA AVENUE, TURN RIGHT BENGAL STREET, TURN RIGHT PROTEA AVENUE, TURN RIGHT NEW STREET, TURN RIGHT BANGALORE DRIVE, TURN RIGHT OLIVE AVENUE, TURN RIGHT FLAMINGO STREET, TURN LEFT HYDRANGEA AVENUE, TURN RIGHT GEMSBOK STREET, TURN LEFT ROSE AVENUE (C/O ROSE AVE AND STATION PLACE)DROP OFF AND LOAD
- 7.1.1.6. LENASIA TAXI RANK (Origin), LENASIA TEMPORARY ALLOCATED TAXI RANK (Destination) -GPCOJ(LUTA)5103(10021P1001LQ00058438)START ROSE AVENUE (C/O ROSE AVE AND STATION PLACE), TURN RIGHT PROTEA AVENUE, TURN RIGHT NEW STREET, TURN LEFT BANGALORE DRIVE, CONTINUE BANGALORE STREET, TURN RIGHT KLIPSPRUIT VALLEY ROAD, CONTINUE R558 ROAD, TURN LEFT WIMBLEDON ROAD, TURN RIGHT STARLING ROAD, TURN LEFT CAMBRIDGE ROAD, TURN RIGHT SHEFFIELD STREET END SHEFFIELD AND GOLDEN HIGHWAY.

RETURN ROUTE

START SHEFFIELD STREET, TURN LEFT CAMBRIDGE ROAD, TURN RIGHT STARLING ROAD, TURN LEFT WIMBLEDON ROAD, TURN RIGHT R558 ROAD, CONTINUE KLIPSPRUIT VALLEY ROAD, TURN LEFT BANGALORE STREET, CONTINUE BANGALORE DRIVE, TURN RIGHT NEW STREET, TURN LEFT PROTEA AVENUE, TURN LEFT ROSE AVENUE (C/O ROSE AVE AND STATION PLACE)

- 7.1.1.7. ZAKARIA PARK TAXI RANK (Origin), Loveday Str A (Loveday & Commissioner) (Destination) -GPCOJ(LUTA)5104(10021U1000F500058439)START TUMERIC DRIVE, CONTINUE CHILLE STREET, TURN RIGHT GOLDEN (R553) HIGHWAY, SHARP RIGHT N12 ON RAMP, TURN LEFT N12 MOROKA BYPASS MAIN ROUTE, TURN LEFT N1 NATIONAL FREEWAY, CONTINUE N1 OFF RAMP TO N12 OFF RAMP, CONTINUE N12 SOUTHERN BYPASS FREEWAY, CONTINUE M1 ON RAMP, CONTINUE M1 FREEWAY, TURN RIGHT M2 FREEWAY, CONTINUE WEST STREET, CONTINUE VILLAGE ROAD, TURN LEFT SAUER STREET, TURN RIGHT MARKET STREET, TURN RIGHT SIEMERT ROAD, TURN RIGHT COMMISSIONER STREET
- 7.1.1.8. LENASIA TAXI RANK (Origin), KLIPTOWN TAXI RANK (Destination) -GPCOJ(LUTA)5101(10021P10020S00058434)START ROSE AVENUE, TURN RIGHT NIRVANA (R554) DRIVE, TURN LEFT KLIPRIVER TURN OFF, TURN LEFT KLIPSPRUIT VALLEY ROAD, CONTINUE MAIN ROAD, TURN LEFT EAST ROAD, CONTINUE BOUNDARY ROAD

RETURN ROUTE

START BOUNDARY ROAD, CONTINUE EAST ROAD, TURN RIGHT MAIN ROAD, CONTINUE KLIPSPRUIT VALLEY ROAD, TURN RIGHT NIRVANA (R554) DRIVE, TURN LEFT ROSE AVENUE

- 7.1.1.9. LENASIA TAXI RANK (Origin), Loveday Str A (Loveday & Commissioner) (Destination) -GPCOJ(LUTA)5105(10021P1000F500058440)START ROSE AVENUE, TURN LEFT FLAMINGO STREET, TURN RIGHT NIRVANA (R554) DRIVE, TURN LEFT KLIPSPRUIT VALLEY ROAD, TURN RIGHT N12 OFF RAMP, CONTINUE N12 MOROKA BYPASS FREEWAY, CONTINUE N12 MOROKA BYPASS MAIN ROUTE, TURN LEFT N1 NATIONAL FREEWAY, CONTINUE SOWETO HIGHWAY OFF RAMP, TURN RIGHT SOWETO HIGHWAY, TURN RIGHT N1 WESTERN BYPASS ON RAMP, CONTINUE N1 NATIONAL FREEWAY, CONTINUE N12 FREEWAY, CONTINUE N1 NATIONAL OFF RAMP, CONTINUE N1 OFF RAMP TO N12 OFF RAMP, CONTINUE N12 SOUTHERN BYPASS FREEWAY, CONTINUE M1 ON RAMP, CONTINUE M1 FREEWAY, TURN RIGHT M2 FREEWAY, WEST STREET, CONTINUE M1 ON RAMP, CONTINUE M1 FREEWAY, TURN RIGHT M2 FREEWAY, CONTINUE WEST STREET, CONTINUE VILLAGE ROAD, TURN LEFT SAUER STREET, TURN RIGHT MARKET STREET, TURN RIGHT SIEMERT ROAD, TURN RIGHT COMMISSIONER STREET
- 7.1.1.1 LENASIA TAXI RANK (Origin), Loveday Str A (Loveday & Commissioner) (Destination) -GPCOJ(LUTA)5105.A1(10021P1000F500058441)START ROSE AVENUE, TURN LEFT FLAMINGO STREET, TURN RIGHT NIRVANA (R554) DRIVE, TURN LEFT KLIPSPRUIT VALLEY ROAD, TURN RIGHT N12 OFF RAMP, CONTINUE N12 MOROKA BYPASS FREEWAY, CONTINUE N12 OFF RAMP, TURN LEFT GOLDEN (R553) HIGHWAY, TURN RIGHT MAIN ROAD, TURN RIGHT COLUMBINE AVENUE, TURN LEFT M1 ON RAMP, CONTINUE M1 FREEWAY, CONTINUE M1 OFF RAMP, CONTINUE BOOYSENS ROAD, CONTINUE SAUER STREET, TURN RIGHT MARKET STREET, TURN RIGHT SIEMERT ROAD, TURN RIGHT COMMISSIONER STREET
- 7.1.1.1 LENASIA TAXI RANK (Origin), Loveday Str A (Loveday & Commissioner) (Destination) -GPCOJ(LUTA)5105.A2(10021P1000F500058442)5105.A2 START ROSE AVENUE, TURN RIGHT PROTEA AVENUE, TURN RIGHT NEW STREET, TURN LEFT BANGALORE DRIVE, CONTINUE BANGALORE STREET, CONTINUE CAPELLA STREET, TURN RIGHT CORONA STREET, TURN RIGHT SAGITTARIUS STREET, TURN LEFT CYGNUS STREET, TURN RIGHT SCORPIO STREET, TURN RIGHT ARCTURUS STREET, TURN RIGHT VOLTA STREET, CONTINUE ARCTURUS STREET, CONTINUE VOLTA STREET, TURN RIGHT KLIPSPRUIT VALLEY ROAD, TURN RIGHT N12 OFF RAMP, CONTINUE N12 MOROKA BYPASS FREEWAY, CONTINUE N12 MOROKA BYPASS MAIN ROUTE, TURN LEFT N1 NATIONAL FREEWAY, CONTINUE N1 OFF RAMP TO N12 OFF RAMP, CONTINUE N12 SOUTHERN BYPASS FREEWAY, CONTINUE N12 SOUTHERN BYPASS OFF RAMP, TURN LEFT XAVIER STREET, CONTINUE CROWNWOOD ROAD, CONTINUE CHURCH STREET, TURN RIGHT CENTRAL AVENUE, CONTINUE MAIN ROAD, CONTINUE MARKET STREET, TURN RIGHT SIEMERT ROAD, TURN RIGHT COMMISSIONER STREET, DROP OFF AND LOAD
- 7.1.1.1 Vlakfontein Temporary Allocated Taxi Rank (Origin), KIBLER PARK TAXI RANK (Destination) -GPCOJ(LUTA)5106(1001F310020V00058444)FROM VLAKFONTEIN INFORMAL TAXI RANK, TURN RIGHT INTO GOLDEN HIGHWAY R553, TURN RIGHT INTO R554, TUNR LEFT INTP VEREENIGING ROAD R554, TURN RIGHT INTO MAIN ROAD R554, PROCEED INTO DUIKER ROAD, PROCEED UNTIL CORNER OF KLIPRIVIER DRIVE AND R556, U-TURN BACK INTO DUIKER ROAD, PROCEED INTO MAIN ROAD R554, TURN RIGHT INTO PEGGY VERA ROAD, TURN LEFT INTO BATTERSEA DRIVE, TURN RIGHT INTO GORDON ROAD, TURN LEFT INTO STANMORE CRESCENT AT KIBLERPARK SHOPPING CENTER DROP OFF AND LOAD.

RETURN ROUTE

TURN LEFT INTO GORDON ROAD, TURN RIGHT INTO MAIN ROAD R554, TURN LEFT INTO VEREENIGING ROAD R554, TURN LEFT INTO GOLDEN HIGHWAY, PROCEED AND TURN LEFT INTO VLAKFONTEIN TEMPORARY ALLOCATED TAXI RANK, DROP OFF AND LOAD.

7.1.1.1 Vlakfontein Temporary Allocated Taxi Rank (Origin), LENASIA MAIN TAXI RANK (Destination) -GPCOJ(LUTA)5107(1001F31001SA00058445)FROM VLAKFONTEIN INFORMAL TAXI RANK, LOAD, TURN RIGHT INTO GOLDEN HIGHWAY (R553), TURN LEFT INTO R554, PROCEED INTO NIRVANA DRIVE EAST, TURN LEFT INTO ROSE AVENUE, AND PROCEED STRAIGHT INTO TAXI RANK AT THE CORNER OF ROSE AVENUE AND STATION STREET, DROP OFF AND LOAD.

RETURN ROUTE

FROM LENASIA TAXI RANK, ON ROSE AVENUE AND STATION STREET, TURN LEFT INTO ROSE AVENUE, TURN RIGHT INTO NIRVANA DRIVE EAST, PROCEED INTO R554, TURN RIGHT INTO GOLDEN HIGHWAY R553, PROCEED AND TURN LEFT INTO VLAKFONTEIN TEMPORARY ALLOCATED TAXI RANK, DROP OFF AND LOAD

1) AOGPGP0111636 2)CK9732857233) PO BOX 430, LENASIA, JOHANNESBURG, 1820
Lenasia United Taxi Association4) LGPGP0155784Replacement of Vehicle5) 1 x 21 (Seating)6)Gazette Number:INCR/DECR 039 (21 Jun 2012)

7.1.) Proposed List of Routes

- 7.1.1.) Minibus taxi-type service
- 7.1.1.1. Vlakfontein Temporary Allocated Taxi Rank (Origin), LENASIA MAIN TAXI RANK (Destination) -GPCOJ(LUTA)5107(1001F31001SA00058445)FROM VLAKFONTEIN INFORMAL TAXI RANK, LOAD, TURN RIGHT INTO GOLDEN HIGHWAY (R553), TURN LEFT INTO R554, PROCEED INTO NIRVANA DRIVE EAST, TURN LEFT INTO ROSE AVENUE, AND PROCEED STRAIGHT INTO TAXI RANK AT THE CORNER OF ROSE AVENUE AND STATION STREET, DROP OFF AND LOAD.

RETURN ROUTE FROM LENASIA TAXI RANK, ON ROSE AVENUE AND STATION STREET, TURN LEFT INTO ROSE AVENUE, TURN RIGHT INTO NIRVANA DRIVE EAST, PROCEED INTO R554, TURN RIGHT INTO GOLDEN HIGHWAY R553, PROCEED AND TURN LEFT INTO VLAKFONTEIN TEMPORARY ALLOCATED TAXI RANK, DROP OFF AND LOAD

7.1.1.2. LENASIA MAIN TAXI RANK (Origin), Eikenhof (Johannesburg South) (Destination) -GPCOJ(LUTA)5108(1001SA12059400058446)FROM LENASIA TAXI RANK, ON ROSE AVENUE AND STATION STREET, TURN LEFT INTO ROSE AVENUE, TURN RIGHT INTO NIRVANA DRIVE EAST, PROCEED INTO R554, PROCEED ACROSS VEREENIGING ROAD, TURN LEFT INTO PEGGY VERA ROAD, U-TURN AT LIDO HOTEL, TURN LEFT INTO KLIPRIVIER ROAD R550, PROCEED TO EIKENHOF SHOPPING CENTER, DROP OFF AND LOAD

RETURN ROUTE FROM EIKENHOF SHOPPING CENTER ON KLIPRIVIER ROAD, TURN LEFT INTO R554, PROCEED ACROSS VEREENIGING ROAD, PROCEED INTO NIRVANA DRIVE EAST, TURN LEFT INTO ROSE AVENUE, PROCEED INTO LENASIA TAXI RANK CORNER OF ROSE AVENUE AND STATION STREET, DROP OFF AND LOAD.

- 7.1.1.3. LENASIA TAXI RANK (Origin), Loveday Str A (Loveday & Commissioner) (Destination) -GPCOJ(LUTA)5105.A2(10021P1000F500058442)5105.A2 START ROSE AVENUE, TURN RIGHT PROTEA AVENUE, TURN RIGHT NEW STREET, TURN LEFT BANGALORE DRIVE, CONTINUE BANGALORE STREET, CONTINUE CAPELLA STREET, TURN RIGHT CORONA STREET, TURN RIGHT SAGITTARIUS STREET, TURN LEFT CYGNUS STREET, TURN RIGHT SCORPIO STREET, TURN RIGHT ARCTURUS STREET, TURN RIGHT VOLTA STREET, CONTINUE ARCTURUS STREET, CONTINUE VOLTA STREET, TURN RIGHT KLIPSPRUIT VALLEY ROAD, TURN RIGHT N12 OFF RAMP, CONTINUE N12 MOROKA BYPASS FREEWAY, CONTINUE N12 MOROKA BYPASS MAIN ROUTE, TURN LEFT N1 NATIONAL FREEWAY, CONTINUE N1 OFF RAMP TO N12 OFF RAMP, CONTINUE N12 SOUTHERN BYPASS FREEWAY, CONTINUE N12 SOUTHERN BYPASS OFF RAMP, TURN LEFT XAVIER STREET, CONTINUE CROWNWOOD ROAD, CONTINUE CHURCH STREET, TURN RIGHT CENTRAL AVENUE, CONTINUE MAIN ROAD, CONTINUE MARKET STREET, TURN RIGHT SIEMERT ROAD, TURN RIGHT COMMISSIONER STREET, DROP OFF AND LOAD
- 7.1.1.4. LENASIA TAXI RANK (Origin), Loveday Str A (Loveday & Commissioner) (Destination) -GPCOJ(LUTA)5105.A3(10021P1000F500058443)START ROSE AVENUE, TURN RIGHT PROTEA AVENUE, TURN RIGHT NEW STREET, TURN LEFT BANGALORE DRIVE, CONTINUE BANGALORE STREET, CONTINUE CAPELLA STREET, TURN RIGHT CORONA STREET, TURN RIGHT SAGITTARIUS STREET, TURN LEFT CYGNUS STREET, TURN RIGHT SCORPIO STREET, TURN RIGHT ARCTURUS STREET, TURN RIGHT VOLTA STREET, CONTINUE ARCTURUS STREET, CONTINUE VOLTA STREET, TURN RIGHT KLIPSPRUIT VALLEY ROAD, TURN RIGHT N12 OFF RAMP, CONTINUE N12 MOROKA BYPASS FREEWAY, CONTINUE N12 MOROKA BYPASS MAIN ROUTE, TURN LEFT N1 NATIONAL FREEWAY, CONTINUE N1 OFF RAMP TO N12 OFF RAMP, CONTINUE N12 SOUTHERN BYPASS FREEWAY, CONTINUE M1 ON RAMP, CONTINUE M1 FREEWAY, SHARP RIGHT M2 (EAST) OFF RAMP, CONTINUE WEST STREET, TURN RIGHT MARKET STREET, TURN RIGHT SIEMERT ROAD, TURN LEFT BERTHA STREET, CONTINUE QUEEN ELIZABETH, CONTINUE SIMMONDS STREET, TURN LEFT MARKET STREET, TURN RIGHT SIEMERT ROAD, TURN RIGHT COMMISSIONER STREET, TURN LOAD
- 7.1.1.5. LENASIA TAXI RANK (Origin), Loveday Str A (Loveday & Commissioner) (Destination) -GPCOJ(LUTA)5105.A1(10021P1000F500058441)START ROSE AVENUE, TURN LEFT FLAMINGO STREET, TURN RIGHT NIRVANA (R554) DRIVE, TURN LEFT KLIPSPRUIT VALLEY ROAD, TURN RIGHT N12 OFF RAMP, CONTINUE N12 MOROKA BYPASS FREEWAY, CONTINUE N12 OFF RAMP, TURN LEFT GOLDEN (R553) HIGHWAY, TURN RIGHT MAIN ROAD, TURN RIGHT COLUMBINE AVENUE, TURN LEFT M1 ON RAMP, CONTINUE M1 FREEWAY, CONTINUE M1 OFF RAMP, CONTINUE BOOYSENS ROAD, CONTINUE SAUER STREET, TURN RIGHT MARKET STREET, TURN RIGHT SIEMERT ROAD, TURN RIGHT COMMISSIONER STREET

- 7.1.1.6. LENASIA TAXI RANK (Origin), LENASIA TAXI RANK (Destination) -GPCOJ(LUTA)5102.A1(10021P10021P00058436)5102.A1 START ROSE AVENUE (C/O ROSE AVE AND STATION PLACE), TURN LEFT NIRVANA (R554) DRIVE, TURN RIGHT DIMPLE STREET, TURN RIGHT DIMPLE, CONTINUE JEWEL, CONTINUE HELIODOR, CONTINUE PROTEA, CONTINUE PROTEA AVENUE, TURN LEFT ROSE AVENUE (C/O ROSE AVE AND STATION PLACE)DROP OFF AND LOAD
- 7.1.1.7. ZAKARIA PARK TAXI RANK (Origin), Loveday Str A (Loveday & Commissioner) (Destination) -GPCOJ(LUTA)5104(10021U1000F500058439)START TUMERIC DRIVE, CONTINUE CHILLE STREET, TURN RIGHT GOLDEN (R553) HIGHWAY, SHARP RIGHT N12 ON RAMP, TURN LEFT N12 MOROKA BYPASS MAIN ROUTE, TURN LEFT N1 NATIONAL FREEWAY, CONTINUE N1 OFF RAMP TO N12 OFF RAMP, CONTINUE N12 SOUTHERN BYPASS FREEWAY, CONTINUE M1 ON RAMP, CONTINUE M1 FREEWAY, TURN RIGHT M2 FREEWAY, CONTINUE WEST STREET, CONTINUE VILLAGE ROAD, TURN LEFT SAUER STREET, TURN RIGHT MARKET STREET, TURN RIGHT SIEMERT ROAD, TURN RIGHT COMMISSIONER STREET
- 7.1.1.8. LENASIA TAXI RANK (Origin), Loveday Str A (Loveday & Commissioner) (Destination) -GPCOJ(LUTA)5105(10021P1000F500058440)START ROSE AVENUE, TURN LEFT FLAMINGO STREET, TURN RIGHT NIRVANA (R554) DRIVE, TURN LEFT KLIPSPRUIT VALLEY ROAD, TURN RIGHT N12 OFF RAMP, CONTINUE N12 MOROKA BYPASS FREEWAY, CONTINUE N12 MOROKA BYPASS MAIN ROUTE, TURN LEFT N1 NATIONAL FREEWAY, CONTINUE SOWETO HIGHWAY OFF RAMP, TURN RIGHT SOWETO HIGHWAY, TURN RIGHT N1 WESTERN BYPASS ON RAMP, CONTINUE N1 NATIONAL FREEWAY, CONTINUE N12 FREEWAY, CONTINUE N1 NATIONAL OFF RAMP, CONTINUE N1 OFF RAMP TO N12 OFF RAMP, CONTINUE N12 SOUTHERN BYPASS FREEWAY, CONTINUE M1 ON RAMP, CONTINUE M1 FREEWAY, TURN RIGHT M2 FREEWAY, CONTINUE WEST STREET, CONTINUE M1 ON RAMP, CONTINUE M1 FREEWAY, TURN RIGHT MARKET STREET, TURN RIGHT SIEMERT ROAD, TURN RIGHT COMMISSIONER STREET
- 7.1.1.9. LENASIA TAXI RANK (Origin), LENASIA TAXI RANK (Destination) -GPCOJ(LUTA)5102.A2(10021P10021P00058437)5102.A2 START ROSE AVENUE (C/O ROSE AVE AND STATION PLACE), TURN RIGHT GEMSBOK STREET, TURN LEFT HYDRANGEA AVENUE, TURN RIGHT FLAMINGO STREET, TURN LEFT AGRA STREET, TURN RIGHT HYDRANGEA AVENUE, TURN RIGHT BENGAL STREET, TURN RIGHT PROTEA AVENUE, TURN RIGHT NEW STREET, TURN RIGHT BANGALORE DRIVE, TURN RIGHT OLIVE AVENUE, TURN RIGHT FLAMINGO STREET, TURN LEFT HYDRANGEA AVENUE, TURN RIGHT GEMSBOK STREET, TURN LEFT ROSE AVENUE (C/O ROSE AVE AND STATION PLACE)DROP OFF AND LOAD
- 7.1.1.1 LENASIA TAXI RANK (Origin), LENASIA TEMPORARY ALLOCATED TAXI RANK (Destination) -GPCOJ(LUTA)5103(10021P1001LQ00058438)START ROSE AVENUE (C/O ROSE AVE AND STATION PLACE), TURN RIGHT PROTEA AVENUE, TURN RIGHT NEW STREET, TURN LEFT BANGALORE DRIVE, CONTINUE BANGALORE STREET, TURN RIGHT KLIPSPRUIT VALLEY ROAD, CONTINUE R558 ROAD, TURN LEFT WIMBLEDON ROAD, TURN RIGHT STARLING ROAD, TURN LEFT CAMBRIDGE ROAD, TURN RIGHT SHEFFIELD STREET END SHEFFIELD AND GOLDEN HIGHWAY.

RETURN ROUTE

START SHEFFIELD STREET, TURN LEFT CAMBRIDGE ROAD, TURN RIGHT STARLING ROAD, TURN LEFT WIMBLEDON ROAD, TURN RIGHT R558 ROAD, CONTINUE KLIPSPRUIT VALLEY ROAD, TURN LEFT BANGALORE STREET, CONTINUE BANGALORE DRIVE, TURN RIGHT NEW STREET, TURN LEFT PROTEA AVENUE, TURN LEFT ROSE AVENUE (C/O ROSE AVE AND STATION PLACE)

7.1.1.1 LENASIA TAXI RANK (Origin), KLIPTOWN TAXI RANK (Destination) -GPCOJ(LUTA)5101(10021P10020S00058434)START ROSE AVENUE, TURN RIGHT NIRVANA (R554) DRIVE, TURN LEFT KLIPRIVER TURN OFF, TURN LEFT KLIPSPRUIT VALLEY ROAD, CONTINUE MAIN ROAD, TURN LEFT EAST ROAD, CONTINUE BOUNDARY ROAD

RETURN ROUTE START BOUNDARY ROAD, CONTINUE EAST ROAD, TURN RIGHT MAIN ROAD, CONTINUE KLIPSPRUIT VALLEY ROAD, TURN RIGHT NIRVANA (R554) DRIVE, TURN LEFT ROSE AVENUE

- 7.1.1.1 LENASIA TAXI RANK (Origin), LENASIA TAXI RANK (Destination) -GPCOJ(LUTA)5102(10021P10021P00058435)START ROSE AVENUE (C/O ROSE AVE AND STATION PLACE), TURN RIGHT PROTEA AVENUE, TURN RIGHT NEW STREET, TURN LEFT BANGALORE DRIVE, CONTINUE BANGALORE STREET, CONTINUE CAPELLA STREET, TURN RIGHT CORONA STREET, TURN RIGHT SAGITTARIUS STREET, TURN LEFT CYGNUS STREET, TURN RIGHT SCORPIO STREET, TURN RIGHT SEINE STREET, TURN RIGHT ARCTURUS STREET, TURN RIGHT VOLTA STREET, CONTINUE ARCTURUS STREET, CONTINUE VOLTA STREET, TURN RIGHT KLIPSPRUIT VALLEY ROAD, TURN LEFT BANGALORE STREET, CONTINUE BANGALORE DRIVE, TURN RIGHT NEW STREET, TURN LEFT PROTEA AVENUE, TURN LEFT ROSE AVENUE (C/O ROSE AVE AND STATION PLACE)
- 7.1.1.1 Vlakfontein Temporary Allocated Taxi Rank (Origin), KIBLER PARK TAXI RANK (Destination) -GPCOJ(LUTA)5106(1001F310020V00058444)FROM VLAKFONTEIN INFORMAL TAXI RANK, TURN RIGHT INTO GOLDEN HIGHWAY R553, TURN RIGHT INTO R554, TUNR LEFT INTP VEREENIGING ROAD R554, TURN RIGHT

INTO MAIN ROAD R554, PROCEED INTO DUIKER ROAD, PROCEED UNTIL CORNER OF KLIPRIVIER DRIVE AND R556, U-TURN BACK INTO DUIKER ROAD, PROCEED INTO MAIN ROAD R554, TURN RIGHT INTO PEGGY VERA ROAD, TURN LEFT INTO BATTERSEA DRIVE, TURN RIGHT INTO GORDON ROAD, TURN LEFT INTO STANMORE CRESCENT AT KIBLERPARK SHOPPING CENTER DROP OFF AND LOAD.

RETURN ROUTE

TURN LEFT INTO GORDON ROAD, TURN RIGHT INTO MAIN ROAD R554, TURN LEFT INTO VEREENIGING ROAD R554, TURN LEFT INTO GOLDEN HIGHWAY, PROCEED AND TURN LEFT INTO VLAKFONTEIN TEMPORARY ALLOCATED TAXI RANK, DROP OFF AND LOAD.

1) AOGPGP0111641 2) SL MASEKO 6704250414084 7	 5694/23 SUPERNTINE STREET, JOHANNESBURG, JOHANNESBURG, 1830 Johannesburg Rustenburg Taxi Association
4) LGPGP0118583 Replacement of Vehicle6)	5) 1 x 21 (Seating) Gazette Number: INCR/DECR 039 (21 Jun 2012)

7.1.) Proposed List of Routes

7.1.1.) Minibus taxi-type service

- 7.1.1.1. JOHANNESBURG PARK CITY MAIN TAXI RANK (Origin), RUSTENBURG TAXI RANK* (Destination) -GPCOJ(JRTA)3901(1001S01001WU00056186)FROM PARK CITY TAXI RANK LOAD INTO WANDERERS STREET TURN RIGHT INTO DE VILLIERS STREET RIGHT INTO RISSIK STREET LEFT INTO WOLMARANS STREET INTO HIGH STREET, TO PORTLANDS AVENUE, INTO MAIN ROAD JOIN ONTDEKKERS ROAD TURN LEFT INTO BARRET ROAD UP TO KRUGERSDORP WEST JOIN R24 TO TARLTON LOAD AND OFF LOAD IN MAGALIESBURG PROCEED ON R24 TO RUSTENBURG DROP OFF AT REX TURN LEFT INTO NELSON MANDELA DRIVE PROCEED STRAIGHT AND TURN RIGHT INTO BETHLEHEM STREET AND SHORT LEFT INTO RUSTENBURG TAXI RANK (PLATFORM 9) LOAD AND RETURN, TURN LEFT INTO BETHLHEM STREET, TURN RIGHT INTO OLIVER TAMBO DRIVE TURN RIGHT INTO BOSCH STREET LEFT INTO FATIMA BHAYAT AND BACK THE SAME ROUTE TO JOHANNESBURG PARK CITY TAXI RANK.
- 7.1.1.2. JOHANNESBURG PARK CITY MAIN TAXI RANK (Origin), PHOKENG SHOPPING CENTRE TAXI RANK* (Destination) - GPCOJ(JRTA)3902(1001S01001X500056187)FROM PARK CITY TAXI RANK LOAD INTO WANDERERS STREET TURN RIGHT INTO DE VILLIERS STREET RIGHT INTO RISSIK STREET LEFT INTO WOLMARANS STREET INTO HIGH STREET, TO PORTLANDS AVENUE, INTO MAIN ROAD JOIN ONTDEKKERS ROAD TURN LEFT INTO BARRET ROAD UP TO KRUGERSDORP WEST JOIN R24 TO TARLTON LOAD AND OFF LOAD IN MAGALIESBURG PROCEED ON R24 TO RUSTENBURG DROP OFF AT REX TURN LEFT INTO NELSON MANDELA DRIVE PROCEED STRAIGHT AND JOIN SWARTRUGGENS ROAD PROCEED STRAIGHT TO SUN CITY ROAD TURN RIGHT INTO PHOKENG SHOPPING CENTRE TAXI RANK LOAD AND RETURN THE SAME ROUTE TO JOHANNESBURG PARK CITY TAXI RANK.
- 7.1.1.3. JOHANNESBURG PARK CITY MAIN TAXI RANK (Origin), MOGWASE TAXI RANK* (Destination) -GPCOJ(JRTA)3903(1001S01001X600056188)FROM PARK CITY TAXI RANK LOAD INTO WANDERERS STREET TURN RIGHT INTO DE VILLIERS STREET RIGHT INTO RISSIK STREET LEFT INTO WOLMARANS STREET INTO HIGH STREET, TO PORTLANDS AVENUE, INTO MAIN ROAD JOIN ONTDEKKERS ROAD TURN LEFT INTO BARRET ROAD UP TO KRUGERSDORP WEST JOIN R24 TO TARLTON LOAD AND OFF LOAD IN MAGALIESBURG PROCEED ON R24 TO RUSTENBURG DROP OFF AT REX TURN LEFT INTO NELSON MANDELA DRIVE PROCEED STRAIGHT AND JOIN SWARTRUGGENS ROAD PROCEED AND TURN RIGHT INTO SUN CITY ROAD VIA PHOKENG SHOPPING CENTRE AND OFF LOAD PROCEED STRAIGHT PASS THROUGH BOSHOEK SHOPPING CENTRE OFF LOAD AND LOAD PROCEED STRAIGHT UP TO LEDIG VILLAGE OFF LOAD PROCEED AND TURN RIGHT INTO MOGWASE ROAD OFF LOAD AT SUN CITY PROCEED STRAIGHT INTO MOGWASE SHOPPING CENTRE TAXI RANK LOAD AND RETURN THE SAME ROUTE TO JOHANNESBURG PARK CITY TAXI RANK.
- 7.1.1.4. JOHANNESBURG PARK CITY MAIN TAXI RANK (Origin), MARIKANA TAXI RANK* (Destination) -GPCOJ(JRTA)3904(1001S01001X700056189)FROM PARK CITY TAXI RANK LOAD INTO WANDERERS STREET TURN RIGHT INTO DE VILLIERS STREET RIGHT INTO RISSIK STREET LEFT INTO WOLMARANS STREET INTO HIGH STREET, TO PORTLANDS AVENUE, INTO MAIN ROAD, TO ONTDEKKERS ROAD TURN RIGHT INTO HENDRICK POTGIETER ROAD TO MULDESDRIFT FOURWAYS STOP TURN RIGHT INTO R55 PROCEED STRAIGHT AND TURN LEFT INTO LANSERIA ROAD PROCEED STRAIGHT TO HARTEBEESPOORT DAM OFF LOAD AND LOAD, AT THE T-JUNCTION - TURN RIGHT TO DANDEREYN THEN TURN LEFT INTO OLD PRETORIA ROAD AND TURN RIGHT INTO MOOINOOI TAXI RANK OFF LOAD AND LOAD PROCEED TO MARIKANA WONDERKOP TAXI RANK OFF LOAD, LOAD AND RETURN THE SAME ROUTE TO JOHANNESBURG PARK CITY TAXI RANK.

1) AOGPGP0111663 2) MC NKOSI 5602125307080

5

6)

1820 JOHANNESBURG NORTHWEST TAXI ASSOCIATION 5) 1 x 21 (Seating)

Gazette Number: INCR/DECR 039 (21 Jun 2012)

7.1.) Proposed List of Routes

4) LGPGP0159578 Replacement of Vehicle

- 7.1.1.) Minibus taxi-type service
- 7.1.1.1. JOHANNESBURG PARK CITY MAIN TAXI RANK (Origin), Taung Taxi Rank (Destination) -

GPCOJ(JNWTA)3501(1001S06000RK10151341)FROM PARK STATION, TURN RIGHT INTO WANDERERS STREET, THEN RIGHT INTO DE VILLIERS STREET AND THEN PROCEED TO TURN LEFT INTO HARRISSON STREET, PROCEED TO TURN RIGHT INTO JEPPE STREET THEN TURN RIGHT INTO NTEMI-MPILISO STREET. PROCEED INTO M1 SOUTH THEN GOING STRAIGHT INTO THE N12 INTER-CHANGE THEN OFF-RAMP INTO N12. PROCEED STRAIGHT INTO POTCHESTROOM PASSING POTCHESTROOM STRAIGHT INTO KLERKSDORP. FROM KLERKSDORP PROCEED STRAIGHT INTO N12 TO WOLMARANSTAD, THEN TURN RIGHT INTO R504 TO SCHWEIZER REINEK, AND THEN ROUTE R506 PAST AANDSTEL, TURN RIGHT AT THE JUNCTION OF R506 AND THEN MANTHESTAD\TAUNG ROAD TO TAUNG TAXI RANK OPPOSITE THE BNDC BUILDING. OFFLOAD AND LOAD.

RETURN BACK THE SAME ROUTE.

- 7.1.1.2. JOHANNESBURG PARK CITY MAIN TAXI RANK (Origin), Taung Taxi Rank (Destination) GPCOJ(JNWTA)3502A (1001S06000RK10151343)(b)FROM PARK STATION, TURN RIGHT INTO WANDERERS STREET, THEN RIGHT INTO DE VILLIERS STREET AND THEN PROCEED TO TURN LEFT INTO HARRISSON STREET, PROCEED TO TURN RIGHT INTO DE VILLIERS STREET THEN TURN RIGHT INTO NTEMI-MPILISO STREET. PROCEED INTO M1 SOUTH THEN GOING STRAIGHT INTO THE N12 INTER-CHANGE THEN OFF-RAMP INTO N12. PROCEED STRAIGHT INTO POTCHESTROOM PASSING POTCHESTROOM STRAIGHT INTO KLERKSDORP.FROM KLERKSDORP TURN RIGHT INTO RS03 AND LEFT INTO R507. PASS HAARTBEESFONTEIN, PROCEED TO OTTOSDAL, GO THROUGH VOORTREKKER STREET, PROCEED TO DELAREYVILLE ON R507, TURN RIGHT INTO GENERAL DELAREY STREET AND LEFT INTO VISAGIE STREET AND PROCEED TO VRYBURG ON R47. TURN RIGHT INTO MARK STREET, VRYBURG, FROM VRYBURG VIA PUDIMOE TO TAUNG TAXI RANK OPPOSITE THE BNDC BUILDING. OFFLOAD AND LOAD. RETURN BACK THE SAME ROUTE.
- 7.1.1.3. JOHANNESBURG PARK CITY MAIN TAXI RANK (Origin), Vryburg Town Rank(Vryburg) (Destination) -GPCOJ(JNWTA)3503(1001S06000Z510152071)FROM PARK STATION, TURN RIGHT INTO WANDERERS STREET, THEN RIGHT INTO DE VILLIERS STREET AND THEN PROCEED TO TURN LEFT INTO HARRISSON STREET, PROCEED TO TURN RIGHT INTO JEPPE STREET THEN TURN RIGHT INTO NTEMI-MPILISO STREET. PROCEED INTO M1 SOUTH THEN GOING STRAIGHT INTO THE N12 INTER-CHANGE THEN OFF-RAMP INTO N12. PROCEED STRAIGHT INTO POTCHESTROOM PASSING POTCHESTROOM STRAIGHT INTO KLERKSDORP.FROM KLERKSDORP TURN RIGHT INTO R503 AND LEFT INTO R507. PASS HAARTBEESFONTEIN, PROCEED TO OTTOSDAL, GO THROUGH VOORTREKKER STREET, PROCEED TO DELAREYVILLE ON R507, TURN RIGHT INTO GENERAL DELAREY STREET AND LEFT INTO VISAGIE STREET AND PROCEED TO VRYBURG ON R47. TURN RIGHT INTO MARK STREET, VRYBURG, AND THEN LEFT INTO MOFFAT STREET AND RIGHT INTO VRYBURG TAXI RANK. OFFLOAD AND LOAD. RETURN BACK THE SAME ROUTE.
- 7.1.1.4. JOHANNESBURG PARK CITY MAIN TAXI RANK (Origin), Vryburg Town Rank(Vryburg) (Destination) -GPCOJ(JNWTA)3503A1(1001S060002510152072)FROM PARK STATION, TURN RIGHT INTO WANDERERS STREET, THEN RIGHT INTO DE VILLIERS STREET AND THEN PROCEED TO TURN LEFT INTO HARRISSON STREET, PROCEED TO TURN RIGHT INTO JEPPE STREET THEN TURN RIGHT INTO NTEMI-MPILISO STREET. PROCEED INTO M1 SOUTH THEN GOING STRAIGHT INTO THE N12 INTER-CHANGE THEN OFF-RAMP INTO N12. PROCEED STRAIGHT INTO POTCHESTROOM PASSING POTCHESTROOM STRAIGHT INTO KLERKSDORP. FROM KLERKSDORP PROCEED STRAIGHT INTO N12 TO WOLMARANSTAD, THEN TURN RIGHT INTO R504 TO SCHWEIZER REINEK, THEN TURN RIGHT INTO ROUTE R506 PROCEEDING STRAIGHT INTO VRYBURG TOWN.ON REACHING VRYBURG, THEN TURN LEFT INTO MOFFAT STREET AND RIGHT INTO VRYBURG TAXI RANK. OFFLOAD AND LOAD. RETURN BACK THE SAME ROUTE.
- 7.1.1.5. JOHANNESBURG PARK CITY MAIN TAXI RANK (Origin), Klerksdorp Taxi Rank(Klerksdorp) (Destination) -GPCOJ(JNWTA)3504(1001S06000XZ10152073)FROM PARK STATION, TURN RIGHT INTO WANDERERS STREET, THEN RIGHT INTO DE VILLIERS STREET AND THEN PROCEED TO TURN LEFT INTO HARRISSON STREET, PROCEED TO TURN RIGHT INTO JEPPE STREET THEN TURN RIGHT INTO NTEMI-MPILISO STREET. PROCEED

INTO M1 SOUTH THEN GOING STRAIGHT INTO THE N12 INTER-CHANGE THEN OFF-RAMP INTO N12. PROCEED STRAIGHT INTO POTCHESTROOM PASSING POTCHESTROOM STRAIGHT INTO KLERKSDORP. IN KLERKSDORP, VIA N12 THEN TURN LEFT INTO PARK STREET AND THEN LEFT INTO NOORD STREET INTO THE KUTLWANO TAXI RANK.OFFLOAD AND LOAD. RETURN BACK THE SAME ROUTE.

- 7.1.1.6. JOHANNESBURG PARK CITY MAIN TAXI RANK (Origin), Potchefstroom Taxi Rank (Destination) -GPCOJ(JNWTA)3508(1001S060011A10152074)FROM PARK STATION, TURN RIGHT INTO WANDERERS STREET, THEN RIGHT INTO DE VILLIERS STREET AND THEN PROCEED TO TURN LEFT INTO HARRISSON STREET, PROCEED TO TURN RIGHT INTO JEPPE STREET THEN TURN RIGHT INTO NTEMI-MPILISO STREET. PROCEED INTO M1 SOUTH THEN GOING STRAIGHT INTO THE N12 INTER-CHANGE THEN OFF-RAMP INTO N12. PROCEED STRAIGHT INTO POTCHESTROOM, THEN VIA N12 TO POTCHEFSTROOM INTO MANDELA DRIVE, THEN RIGHT INTO GOUWS STREET AND THEN LEFT INTO NEW MARKET STREET TAXI RANK.OFFLOAD AND LOAD. RETURN BACK THE SAME ROUTE.
- 7.1.1.7. JOHANNESBURG PARK CITY MAIN TAXI RANK (Origin), Kuruman Taxi Rank (Destination) -GPCOJ(JNWTA)3505A1(1001S090012310152140)FROM PARK STATION, TURN RIGHT INTO WANDERERS STREET, THEN RIGHT INTO DE VILLIERS STREET AND THEN PROCEED TO TURN LEFT INTO HARRISSON STREET, PROCEED TO TURN RIGHT INTO JEPPE STREET THEN TURN RIGHT INTO NTEMI-MPILISO STREET. PROCEED INTO M1 SOUTH THEN GOING STRAIGHT INTO THE N12 INTER-CHANGE THEN OFF-RAMP INTO N12. PROCEED STRAIGHT INTO POTCHESTROOM PASSING POTCHESTROOM STRAIGHT INTO KLERKSDORP. FROM KLERKSDORP PROCEED STRAIGHT INTO N12 TO WOLMARANSTAD, THEN TURN RIGHT INTO R504 TO SCHWEIZER REINEK, THEN TURN RIGHT INTO ROUTE R506 PROCEEDING STRAIGHT INTO VRYBURG TOWN. IN VRYBURG, THEN TURN LEFT INTO ROUTE R27 TO KURUMAN. PROCEED STRAIGHT UNTIL REACHING THE KURUMAN DOWN THEN TURN RIGHT INTO THE KURUMAN TAXI RANK.OFFLOAD AND LOAD. RETURN BACK THE SAME ROUTE.
- 7.1.1.8. JOHANNESBURG PARK CITY MAIN TAXI RANK (Origin), Kuruman Taxi Rank (Destination) -GPCOJ(JNWTA)3505(1001S090012310152141)FROM PARK STATION, TURN RIGHT INTO WANDERERS STREET, THEN RIGHT INTO DE VILLIERS STREET AND THEN PROCEED TO TURN LEFT INTO HARRISSON STREET, PROCEED TO TURN RIGHT INTO JEPPE STREET THEN TURN RIGHT INTO NTEMI-MPILISO STREET. PROCEED INTO M1 SOUTH THEN GOING STRAIGHT INTO THE N12 INTER-CHANGE THEN OFF-RAMP INTO N12. PROCEED STRAIGHT INTO POTCHESTROOM PASSING POTCHESTROOM STRAIGHT INTO KLERKSDORP.FROM KLERKSDORP TURN RIGHT INTO R503 AND LEFT INTO R507. PASS HAARTBEESFONTEIN, PROCEED TO OTTOSDAL, GO THROUGH VOORTREKKER STREET, PROCEED TO DELAREYVILLE ON R507, TURN RIGHT INTO GENERAL DELAREY STREET AND LEFT INTO VISAGIE STREET AND PROCEED TO VRYBURG ON R47.IN VRYBURG, THEN TURN LEFT INTO ROUTE R27 TO KURUMAN. PROCEED STRAIGHT UNTIL REACHING THE KURUMAN DOWN THEN TURN RIGHT INTO THE KURUMAN TAXI RANK.OFFLOAD AND LOAD. RETURN BACK THE SAME ROUTE.
- 7.1.1.9. JOHANNESBURG PARK CITY MAIN TAXI RANK (Origin), Pampierstad Taxi Rank (Destination) GPCOJ(JNWTA)3506 (1001S090011U10152142)FROM PARK STATION, TURN RIGHT INTO WANDERERS STREET, THEN RIGHT INTO DE VILLIERS STREET AND THEN PROCEED TO TURN LEFT INTO HARRISSON STREET, PROCEED TO TURN RIGHT INTO JEPPE STREET THEN TURN RIGHT INTO NTEMI-MPILISO STREET. PROCEED INTO M1 SOUTH THEN GOING STRAIGHT INTO THE N12 INTER-CHANGE THEN OFF-RAMP INTO N12. PROCEED STRAIGHT INTO POTCHESTROOM PASSING POTCHESTROOM STRAIGHT INTO KLERKSDORP. FROM KLERKSDORP PROCEED STRAIGHT INTO N12 TO WOLMARANSTAD, FROM WOLMARANSTAD VIA N12 TO CHRISTIANA, AND THEN PROCEED VIA N12 STILL INTO R506 TO JAN KEMPSDORP, THEN RIGHT INTO R47 TO HARTSWATER. PROCEED STRAIGHT AND THEN LATER TURN LEFT INTO A PAMPIERSTAD ROAD SIGN. PROCEED STRAIGHT UNTIL TURNING RIGHT INTO THE PAMPIERSTAD TAXI RANK.OFFLOAD AND LOAD. RETURN BACK THE SAME ROUTE.
- 7.1.1.1 JOHANNESBURG PARK CITY MAIN TAXI RANK (Origin), Orkney Taxi Rank(Klerksdorp) (Destination) -GPCOJ(JNWTA)3507 (1001S06000Z410152143)FROM PARK STATION, TURN RIGHT INTO WANDERERS STREET, THEN RIGHT INTO DE VILLIERS STREET AND THEN PROCEED TO TURN LEFT INTO HARRISSON STREET, PROCEED TO TURN RIGHT INTO JEPPE STREET THEN TURN RIGHT INTO NTEMI-MPILISO STREET. PROCEED INTO M1 SOUTH THEN GOING STRAIGHT INTO THE N12 INTER-CHANGE THEN OFF-RAMP INTO N12. PROCEED STRAIGHT INTO POTCHESTROOM THEN PROCEED STRAIGHT VIA N21 TOWARDS KLERKSDORP. TURN LEFT INTO R502 TO ORKNEY AND LEFT INTO SHAFT NO 1 TAXI RANK, OFFLOAD.THEN PROCEED STRAIGHT BACK INTO R502 TO ORKNEY TAXI RANK.OFFLOAD AND LOAD. RETURN BACK THE SAME ROUTE.

1

- 1) AOGPGP0111515 2) ME MABUZA 5705245311088 7
- 4) LGPGP0158110 Replacement of Vehicle
- 6)
- 7.1.) Proposed List of Routes
- 7.1.1.) Minibus taxi-type service
- 7.1.1.1. JOHANNESBURG PARK CITY MAIN TAXI RANK (Origin), BUSHBUCKRIDGE TAXI RANK* (Destination) -GPCOJ(JNBTA)3701(1001S01001VW00056134)FROM JOHANNESBURG PARK CITY TAXI RANK LOAD INTO WANDERERS STREET TURN RIGHT DE VILLIERS STREET TURN RIGHT RISSIK STREET PROCEED STRAIGHT AND TURN RIGHT INTO SMITH STREET PROCEED TO SARATOGA VIA CHARLTON TERRACE TO BETRAMS ROAD TURN LEFT INTO KITCHENER AVENUE, THROUGH BROADWAY AND JOIN R22, THEN N12 WHICH LEADS TO WITBANK N4 TO NELSPRIUT VIA WONDERFONTEIN, BELFAST, MACHADODORP, WATERVALBOVEN, NGODWANA AND ELANDSHOEK AND PROCEED TO NELSPRUIT AND TURN INTO R40/R538 THROUGH WHITERIVER, HAZYVIEW, AND MARITE TO BUSHBUCKRIDGE TAXI RANK, LOAD AND COME BACK THE SAME ROUTE TO JOHANNESBURG PARK CITY TAXI RANK.
- 7.1.1.2. JOHANNESBURG PARK CITY MAIN TAXI RANK (Origin), NELSPRUIT TAXI RANK* (Destination) -GPCOJ(JNBTA)3702(1001S01001VX00056135)FROM JOHANNESBURG PARK CITY TAXI RANK LOAD INTO WANDERERS STREET TURN RIGHT DE VILLIERS STREEET TURN RIGHT RISSIK STREET PROCEEDS INTO SMITH STREET PROCEED TO SARATOGA VIA CHARLTON TERRACE, TO BETRAMS ROAD. TURN LEFT INTO KITCHENER AVENUE, THROUGH BROADWAY AND JOIN R22, THEN N12 TO WITBANK N4 TO NELSPRUIT VIA WONDERFONTEIN PROCEED TO BELFAST TURN LEFT INTO R33 AND OFF LOAD PASSENGERS IN BELFAST CBD BACK TO N4 VIA MACHADODORP, WATERVALBOVEN, NGODWANA AND ELANDSHOEK IN NELSPRUIT TURN LEFT INTO OLD PRETORIA ROAD JOIN ANDERSON STREET INTO NELSPRUIT TAXI RANK LOAD AND RETURN BACK THE SAME ROUTE TO JOHANNESBURG PARK CITY TAXI RANK.
- 7.1.1.3. JOHANNESBURG PARK CITY MAIN TAXI RANK (Origin), MATIBIDI TAXI RANK* (Destination) -GPCOJ(JNBTA)3703(1001S01001VY00056279)FROM JOHANNESBURG PARK CITY TAXI RANK LOAD INTO WANDERERS STREET TURN RIGHT DE VILLIERS STREET TURN RIGHT RISSIK STREET PROCEED INTO SMITH STREET PROCEED TO SARATOGA VIA CHARLTON TERRACE, TO BETRAMS ROAD, TURN LEFT INTO KITCHENER AVENUE, THROUGH BROADWAY AND JOIN R22 THEN N12 TO WITBANK N4 PROCEED THROUGH WONDERFONTEIN PROCEED TO BELFAST TURN LEFT INTO R33 TURN RIGHT INTO R540 TO DULLSTROOM, LYDENBURG INTO R36, ORIGSTAD JOIN R532 INTO MATIBIDI TAXI RANK LOAD AND RETURN THE SAME ROUTE TO JOHANNESBURG TO PARK CITY TAXI RANK.
- 7.1.1.4. JOHANNESBURG PARK CITY MAIN TAXI RANK (Origin), KOMATIPOORT/ LEBOMBO TAXI RANK* (Destination) -GPCOJ(JNBTA)3704(1001S01001VZ00056280)FROM JOHANNESBURG PARK CITY TAXI RANK LOAD INTO WANDERERS STREET TURN RIGHT DE VILLIERS STREET TURN RIGHT RISSIK STREET PROCEED INTO SMITH STREET, PROCEED TO SARATOGA VIA CHARLTON TERRACE, TO BETRAMS ROAD. TURN LEFT INTO KITCHENER AVENUE THROUGH BROADWAY AND JOIN R22, THEN N12 TO WITBANK N4 TO NELSPRUIT VIA WONDERFONTEIN, BELFAST, MACHADODORP, WATERVALBOVEN, NGODWANA AND ELANDSHOEK PASS NELSPRUIT PROCEED ON N4 TO KOMATIPOORT OFF LOAD AT KAAPMUIDEN LOAD AND OFF LOAD AT MALELANE TAXI RANK AND PROCEED TO KOMATIPOORT TAXI RANK LOAD AND COME THE SAME ROUTE TO JOHANNESBURG PARK CITY TAXI RANK.

3) P.O BOX 1307, DALPARK EXT 1, DALPARK, 1552 JOHANNESBURG NELSPRUIT BUSH TAXI ASSOCIATION

Gazette Number: INCR/DECR 039 (21 Jun 2012)

^{5) 1} x 21 (Seating)

5) 1 x 21 (Seating)

- 1) AOGPGP0111515 2) ME MABUZA 5705245311088 7
- 3) P.O BOX 1307, DALPARK EXT 1, DALPARK, 1552 JOHANNESBURG NELSPRUIT BUSH TAXI ASSOCIATION

Gazette Number: INCR/DECR 039 (21 Jun 2012)

4) LGPGP0158110 Replacement of Vehicle

6)

- 7.1.) Proposed List of Routes
- 7.1.1.) Minibus taxi-type service
- 7.1.1.1 JOHANNESBURG PARK CITY MAIN TAXI RANK (Origin), BUSHBUCKRIDGE TAXI RANK* (Destination) -GPCOJ(JNBTA)3701(1001S01001VW00056134)FROM JOHANNESBURG PARK CITY TAXI RANK LOAD INTO WANDERERS STREET TURN RIGHT DE VILLIERS STREET TURN RIGHT RISSIK STREET PROCEED STRAIGHT AND TURN RIGHT INTO SMITH STREET PROCEED TO SARATOGA VIA CHARLTON TERRACE TO BETRAMS ROAD TURN LEFT INTO KITCHENER AVENUE, THROUGH BROADWAY AND JOIN R22, THEN N12 WHICH LEADS TO WITBANK N4 TO NELSPRIUT VIA WONDERFONTEIN, BELFAST, MACHADDORP, WATERVALBOVEN, NGODWANA AND ELANDSHOEK AND PROCEED TO NELSPRUIT AND TURN INTO R40/R538 THROUGH WHITERIVER, HAZYVIEW, AND MARITE TO BUSHBUCKRIDGE TAXI RANK, LOAD AND COME BACK THE SAME ROUTE TO JOHANNESBURG PARK CITY TAXI RANK.
- 7.1.1.2. JOHANNESBURG PARK CITY MAIN TAXI RANK (Origin), NELSPRUIT TAXI RANK* (Destination) -GPCOJ(JNBTA)3702(1001S01001VX00056135)FROM JOHANNESBURG PARK CITY TAXI RANK LOAD INTO WANDERERS STREET TURN RIGHT DE VILLIERS STREEET TURN RIGHT RISSIK STREET PROCEEDS INTO SMITH STREET PROCEED TO SARATOGA VIA CHARLTON TERRACE, TO BETRAMS ROAD. TURN LEFT INTO KITCHENER AVENUE, THROUGH BROADWAY AND JOIN R22, THEN N12 TO WITBANK N4 TO NELSPRUIT VIA WONDERFONTEIN PROCEED TO BELFAST TURN LEFT INTO R33 AND OFF LOAD PASSENGERS IN BELFAST CBD BACK TO N4 VIA MACHADODORP, WATERVALBOVEN, NGODWANA AND ELANDSHOEK IN NELSPRUIT TURN LEFT INTO OLD PRETORIA ROAD JOIN ANDERSON STREET INTO NELSPRUIT TAXI RANK LOAD AND RETURN BACK THE SAME ROUTE TO JOHANNESBURG PARK CITY TAXI RANK.
- 7.1.1.3. JOHANNESBURG PARK CITY MAIN TAXI RANK (Origin), MATIBIDI TAXI RANK* (Destination) -GPCOJ(JNBTA)3703(1001S01001VY00056279)FROM JOHANNESBURG PARK CITY TAXI RANK LOAD INTO WANDERERS STREET TURN RIGHT DE VILLIERS STREET TURN RIGHT RISSIK STREET PROCEED INTO SMITH STREET PROCEED TO SARATOGA VIA CHARLTON TERRACE, TO BETRAMS ROAD, TURN LEFT INTO KITCHENER AVENUE, THROUGH BROADWAY AND JOIN R22 THEN N12 TO WITBANK N4 PROCEED THROUGH WONDERFONTEIN PROCEED TO BELFAST TURN LEFT INTO R33 TURN RIGHT INTO R540 TO DULLSTROOM, LYDENBURG INTO R36, ORIGSTAD JOIN R532 INTO MATIBIDI TAXI RANK LOAD AND RETURN THE SAME ROUTE TO JOHANNESBURG TO PARK CITY TAXI RANK.
- 7.1.1.4. JOHANNESBURG PARK CITY MAIN TAXI RANK (Origin), KOMATIPOORT/ LEBOMBO TAXI RANK* (Destination) -GPCOJ(JNBTA)3704(1001S01001VZ00056280)FROM JOHANNESBURG PARK CITY TAXI RANK LOAD INTO WANDERERS STREET TURN RIGHT DE VILLIERS STREET TURN RIGHT RISSIK STREET PROCEED INTO SMITH STREET, PROCEED TO SARATOGA VIA CHARLTON TERRACE, TO BETRAMS ROAD. TURN LEFT INTO KITCHENER AVENUE THROUGH BROADWAY AND JOIN R22, THEN N12 TO WITBANK N4 TO NELSPRUIT VIA WONDERFONTEIN, BELFAST, MACHADODORP, WATERVALBOVEN, NGODWANA AND ELANDSHOEK PASS NELSPRUIT PROCEED ON N4 TO KOMATIPOORT OFF LOAD AT KAAPMUIDEN LOAD AND OFF LOAD AT MALELANE TAXI RANK AND PROCEED TO KOMATIPOORT TAXI RANK LOAD AND COME THE SAME ROUTE TO JOHANNESBURG PARK CITY TAXI RANK.

OP.8362468. (2) THANDIXOLO TRANSPPORT SERVICES CC ID NO 200900728607. (3) DISTRICT: JOHANNESBURG. POSTAL ADDRESS: P O BOX 876, ROOIHUISKRAAL, ROOIHUISKRAAL, 0154. (4) NEW APPLICATION. (5) 2 X 5 PASSENGERS. (6) THE CONVEYANCE OF OTHER. (7) AUTHORITY: THE CONVEYANCE: TOURISTS SERVICE NATIONAL ROUTE CODE : BOARD CODE: DESTINATION : TO ALL TOURRIST ATTRACTIONS WITHIN THE REPUBLIC OF SOUTH AFRICA. ORIGIN: FROM POINTS WITHIN GAUTENG. DESCRIPTION : TOURIST AND THEIR PERSONAL EFFECTS FROM POINTS WITHIN GAUTENG TO TOURIST ATTRACTIONS WITHIN THE REPUBLIC OF SOUTH AFRICA AND RETURN. TIME TABLES : ON PRE-ARRANGED TRIPS. SERVICE CONDITIONS IMPOSED BY THE BOARD : 1. THIS OPERATING LICENCE IS SUBJECT TO ALL THE RELEVANT PROVISIONS OF THE GAUTENG PUBLIC PASSENGER ROAD TRANSPORT ACT 7 OF 2001, THE GAUTENG PUBLIC PASSENGER ROAD TRANSPORT REGULATIONS OF 2002, THE NATIONNAL LAND TRANSPORT TRANSITION ACT ACT 22 OF 2000, ROAD TRAFFIC ACT 93 OF 1996, REGULATION IN TERMS OF NATIONAL ROAD TRAFFIC ACT, 1996AND ALL THE RELEVANT LOCAL AUTHORITIES BY LAWS WITHIN APPLICANTS AREA OF OPERATION. 2.A VALID CERTIFICATE OF FITNESS (COF) MUST BE SUMBMITTED TO THE BOARD ON AN ANNUAL BASIS, ONE YEAR FROM THE DATE OF ISSUE. 3. THE PERMIT HOLDER SHALL HAVE PUBLIC PASSENGER INSURANCE TO THE VALUE DERTEMINED BY THE BOARD, WHICH SHALL BE VALID FOR THE DURATION OF THE OPERATING LICENCE. AFRICA. OPERATING LICENCE THE PUBLIC PASSENGER LIABILITY INSURACE SHALL BE AVAILABLE 4. IN THE 4. THE PUBLIC PASSENGER LIABILITY INSURACE SHALL BE AVAILABLE IN VEHICLE FOR INSPECTION AT ALL TIMES. 5.THE DISTIGUISHING MARK ISSUED WITH THE OPERATING LICENCE MUS DISPLAYED ON THE VEHICLE AT ALL TIMES IN THE MANNER PRESCRIBED. 6. THE DRIVER OF THE VEHICLE MUST BE IN POSSESSION OF A VALID PROFFESSIONAL DRIVING PERMIT (PRDP) MUST BE 7.NO DAILY SCHEDULED SERVICES OPERATION IN ACCORDANCE WITH A WILL BE UNDERTATEN BY THE HOLDER OF THIS OPERATING LICENCE IN TERMS OF THIS AUTHORITY FROM ANY POINT REFERRED TO IN THE SAID AUTHORITY TO ANY OTHER POINT REFERRED TO HEREIN. 8. THE SAME TOURIST SHALL 8.THE SAME TOURIST SHALL EMBARK AND DISEMBARK AT THE SAME POINT OF EMBARKING NOT WITHSTANDING THAT THE POINT OF EMBARKING MAY DIFFER FROM THE THE POINT REFERRED TO HEREIN. 9.THE TOURIST TRAVEL AS A GROUP AND THE TOURISTS COMPRISING SUCH A GROUP SHALL EMBARK AND DISEMBARK AS A GROUP AT THE SAME POINT OF EMBARKING NOT WITHSTANDING THAT THE POINT OF EMBARKING MAY DIFFER FROM THE POINT OF DISEMBARKING DISEMBARKING . WHEN TOURIST ARE CONVEYED THE DRIVER OF THE VEHICLE TO WHICH THIS OPERATING LICENCE RELATES OR ANY OTHER PERSON ACCOMPANYING THE TOURIST, FURNISHES SUCH TOURISTS WITH INFORMATION OR COMMENTS WITH REGARD TO ANY MATTER, SUCH A DRIVER OR ANY OTHER PERSON MUST BE REGISTERED AS A TOURIST GUIDE FOR THE RELEVANT GEOGRAPHICAL AREA IN WHICH THE CONVEYANCE TAKES PLACE OR BE REGISTERED AS A SPECIALIST TOUR GUIDE (SECTION 21 OF THE TOURISM ACT) TOUR GUIDE APPROPRIATE TO THAT AREA OR RELEVANT MATTER. 10.IN THE CASE OF A VEHICLE TRANSPORTING LESS THAN NINE PASSENGERS THE DRIVER CAN ALSO ACT AS THE TOUR GUIDE PROVIDED THAT HE/SHE IS OUDALISTED TO DO SO THE TOURISM ACT) TOUR GUIDE APPROPRIATE TO THAT AREA OR RELEVANT MATTER 10.IN THE CASE OF A VEHICLE TRANSPORTING LESS THAN NINE PASSENGERS TH DRIVER CAN ALSO ACT AS THE TOUR GUIDE PROVIDED THAT HE/SHE IS QUALIFIED TO DO SO. 11.THE VEHICLE THAT WAS APPROVED FOR THE OPERATIONS SHALL NOT BE ALTERED WITHOUT THE BOARDS APPROVAL . 12.THE AUTHORITY AND CONDITIONS CONTAINED HEREIN MAY BE REVEIWED AT ANY TIME. ANY TIME. NOTE THESE CONDITIONS MUST BE DISPLAYED WITHIN THE VEHICLE AT ALL TIMES SHUTTLE SERVICE CONTENTION OF SHUTTLE SERVICE: THE CONVEYANCE OF :SHUTTLE SERVICE: NATIONAL ROUTE CODE: BOARD ROUTE CODE: DESTINATION :OR TAMBO INTERNATIONAL AIRPORT ORIGIN:FROM FOURWAYS,SANDTON,KRUGERSDORP,SOWETO,JHB CBD,MIDRAND,PRETORIA DESCRIPTION:SHUTTLE SERVICE MEANS A PUBLIC PASSENGR ROAD TRANSPORT SERVICE PROVIDED IN (*): THE FOLLOWING LIMITED AREA THE FOLLOWING LIMITED AREA: ON THE FOLLOWING FIXED ROUTES (*DELETE THE ITEM THAT IS NOT RELEVANT) TIME TABLES:THIS IS A SCHEDULED **SERVICE AVAILABLE AT THE FOLLOWING TIMES (**ADD IN RELEVANT TIME TABLE HERE OR UNSSCHEDULED ON DEMAND ,AS REFERRED TO IN SECTION 17 OF THE GPPRTA; SERVICE CONDITIONS IMPOSED BY THE BOARD: .THIS OPERATING LICENCE IS SUBJECT TO ALL THE RELEVANT PROVINCES OF THE GAUTENG PUBLIC PASSENGER ROAD TRANSPORT REGULATIONS OF 2002, THE NATIONAL LAND TRANSPORT TRANSITION ACT 22 OF 2000, NATIONAL ROAD TRAFFIC ACT, 1996 AND ALL BY LAWS RELEVENT TO THE LOCAL AITHORITIES WHERE THE OPERATES.18 .A VALID CERTIFICATE OF FITNESS (COF) MUST BE SUBMITTED TO THE BOARD ON AN

ANNAUL BASIS ONE YEAR FROM THE DATE OF ISSUE . .THE PERMIT HOLDER SHALL HAVE PUBLIC PASSENGER LIABILITY INSURANCE IN SUCH AMOUNTS AS DETERMINED BY THE BOARD ,WHICH SHALL BE VALID FOR THE DURATION OF THE PERIOD OF THE OPERATING LICENCE AND WHICH SHALL BE AVAILABLE IN THE OF THE PERIOD OF THE OPERATING LICENCE AND WHICH SHALL BE AVAILABLE IN THE VEHICLE FOR INSPECTION AT ALL TIMES . THE DISTINGUISHING MARK ISSUED WITH THE OPERATING LICENCE MUST DISPLAYED ON THE VEHICLE AT ALL TIMES IN THE MANNER PRESCRIBED. .THE DRIVER OF THE VEHICLE MUST IN POSSESSION AF A VALID PROFESSIONAL DRIVING PERMIT (PRDP). .A PREDETERMINED TARIFF OF - PER ROUTE - WHICH IS ADVERTISED AT - AS -APPROVED BY THE BOARD WILL BE CHARGED. .THE VEHICLE MUST BE MARKED IN THE PRESCRIBED MANNER. .THE VEHICLE THAT WAS APPROVED FOR THE OPERATIONS MAY NOT BE ALTERED WITHOUT BOARDS APPROVAL .THE AUTHORITY AND CONDITIONS CONTAINED HEREIN MAY BE REVIEWED AT ANY TIME NOTE:THESE CONDITION MUST BE DISPLAYED WITHIN THE VEHICLE FROM TO PRICE Τo PRICE FROM JHB INTERNATIONAL AIRPORT FOURWAYS R350.00 JHB INTERNATIONAL AIRPORT JHB INTERNATIONAL AIRPORT JHB INTERNATIONAL AIRPORT SANDTON R350.00 KRUGERDORP R450.00 SOWETO R450.00 JHB INTERNATIONAL AIRPORT JHB INTERNATIONAL AIRPORT JHB INTERNATIONAL AIRPORT JHB CBD R350.00 MIDRAND R350.00 PRETORIA R350.00 OP.8382780. (2) NELSON DV ID NO 6308275123082. POSTAL ADDRESS: 38 RUTIEL CRESENT, EXT 5, ENNERDALE, 1830. (4) TRANSFER OF PERMIT, PERM NO. 153030/5 FROM KLASEN HJ (4 X PASSENGERS, DISTRICT: JOHANNESBURG). (7) AUTHORITY AS IN LAST MENTIONED PERMIT(S). POSTAL ADDRESS: 38 PERMIT OP.8387756. (2) MAEPA CJ ID NO 6812195339082. (3) DISTRICT: JOHANNESBURG. POSTAL ADDRESS: BOX 20535, CRYSTAL PARK, BENONI, 1515. (4 NEW APPLICATION. (5) 1 X 14 PASSENGERS. (6) THE CONVEYANCE OF ORGANISED (4) PARTIES. (7) AUTHORITY: THE CONVEYANCE : CHARTER TYPE SERVICE NATIONAL ROUTE CODE: BOAED CODE BOAED CODE : DESTINATION: INATION: TO POINTS WITH A COMMON DESTINATION WITHIN THE BONDARIES OF REPUBLIC OF SOUTH AFRICA AND BACK TO POINTS WITHIN THE PROVINCE OF THE GAUTENG.

THE REPUBLIC OF SOUTH AFRICA AND BACK TO POINTS WITHIN THE PROVINCE OF GAUTENG. ORIGIN : FROM POINTS SITUATED WITHIN THE PROVINCE OF GAUTENG. DESCRIPTION :TRIPS MUST BE BETWEEN POINTS SITUATED WITHIN THE PROVINCE GAUTENG TO POINTS WITH A COMMON DESTINATION WITHIN THE BOUNDARIES OF OF THE REPUBLIC OF SOUTH AFRICA AND TRANSPORTIN THE SAME GROUP BACK TO THE STARTING POINTS WITHIN THE PROVINCEOF GAUTENG. TIME TABLES:PRE-ARRANGED TRIPS . SERVICE CONDITIONS IMPOSED BY THE BOARD: 1.THIS OPERATING LICENCE IS SUBJECT TO ALL THE RELEVANT PROVISIONS OF THE GAUTENG PUBLIC PASSENGER ROAD TRANSPORT ACT 7 OF 2001,THE GAUTENG PUBLIC PASSENGER ROAD TRANSPORT REGULATIONS OF 2002,THE NATIONAL LAND TRANSPORT TRANSITION ACT 22 OF 2000,NATIONAL ROAD TRAFFIC ACT 93 OF 1996, REGULATIONS IN TERMS OF NATIONAL ROAD TRAFFIC ACT,1996 AND ALL THE RELEVANT LOCAL AUTHORIES BY LAWS WITHIN THE APPLICANTS AREA OF OPERATION. 2.A VALID CERTIFICATE OF FITNESS (COF) MUST BE SUBMITTED TO THE BOARD ON AN ANNUAL BASIS, THAT IS,ONE YEAR FROM THE DATE OF ISSUE. 3.THE VEHICLE THAT WAS APPROVED FOR THE OPERATIONS SHALL NOT BE ALTERED WITHOUT THE BOARGS APPROVAL. 4.THE PERMIT HOLDER SHALL HAVE PUBLIC PASSENGER LIABILITY INSURANCE TO THE VALUE DETERMINED BY THE BOARD,WHICH SHALL BE VALUE FOR THE DUIRATION OF THE OPERATING LICENCE.

VALUE DETERMINED BY THE BOARD, WHICH SHALL BE VALUE FOR THE DETERMINED BY THE BOARD, WHICH SHALL BE VALUE FOR THE DETERMINED OF THE VEHICLE OPERATING LICENCE. 5. THE PUBLIC PASSENGER LIABILITY INSURANCE SHALL BE AVAILBLE IN THE VEHICLE FOR INSPECTION AT ALL TIMES. 6. THE DISTINGUISHING MARK ISSUED WITH THE OPERATING LICENCE MUST BE DISPLAYED ON THE VEHICLE AT ALL TIMES IN THE MANNER PRESCRIBED. 7. THE DRIVER OF THE VEHICLE MUST BE IN POSSESSION OF A VALID PROFESSIONAL DRIVING PERMIT(PRDP). 8 THIS SERVICE IS FOR THE CONVEYANCE OF GROUPS OF PASSEBGERS ON

DRIVING PERMIT(PRDP). 8.THIS SERVICE IS FOR THE CONVEYANCE OF GROUPS OF PASSEBGERS ON PRE-ARRANGE TRIPS INCLUDING SPECIAL EVENTS WITH A CHAUFFER DRIVEN VEHICLE. 9.A "SPECIAL EVENT" MEANS A CULTURAL.MARRIAGE,FUNERALS,RELIGIOUS,SPORTING (SUPPORTERS OR PARTICIPANTS),RECREATIONAL EVENT,OR ANY ENTERTAINTMENT,CONFERENCE.EXHIBITION OR SHOW,WHICH IS TO OCCUR OR BE HELD ON A SPECIFIC DAY OR A NUMBER OF SPECIFIC CONSECUTIVE DAYS AT A PREDETERMINED VENUE OR VENUES. 10.THE VEHICLE MUST BE MARKED IN THE PRESCRIBED MANNER. 11.IN THE CASE OF LONG DISTANCE SERVICE THE HOLDER MUST KEEP IN THE VEHICLE A COMPLETE PASSENGER LIST AS PRESCIBED,NAMELY NAME OF PASSENGER,CONTACT PERSON,CONTACT NUMBER AND ADRRESS. 12.THE AUTHORITY AND CONDITIONS CONTAINED HEREIN MAY BE REVIEWED AT ANY

No. 35484 89

TIME. NOTE: THESE CONDITIONS MUST BE DISPLAYED WITHIN THE VEHICLE AT ALL TIMES. OP.8387920. (2) MANAVHELA MP ID NO 5104255541083. POSTAL ADDRESS: 18181 LEOKA CRESCENT, EXTENTION 25, VOSLORUS, 1475. (4) TRANSFER OF PERMIT, PERMIT NO. 1004853/2 FROM BESTWHEELS CC (4 X PASSENGERS, DISTRICT: RICHMOND (NATAL)). (7) AUTHORITY AS IN LAST MENTIONED PERMIT(S). OP.8387964. (2) SKILLS BOUTIQUE TRADING ID NO 200603402807. (3) DISTRICT: JOHANNESBURG. POSTAL ADDRESS: 08 HARRY STREET, DUNVEGAN, EDENVALE, 1609. (4) NEW APPLICATION. (5) 1 X 65 PASSENGERS. (6) THE CONVEYANCE OF OTHER. (7) AUTHORITY: THE CONVEYANCE: TOURISTS SERVICE NATIONAL ROUTE CODE : BOARD CODE: DESTINATION : TO ALL TOURRIST ATTRACTIONS WITHIN THE REPUBLIC OF SOUTH AFRICA. ORIGIN: FROM POINTS WITHIN GAUTENG. DESCRIPTION : TOURIST AND THEIR PERSONAL EFFECTS FROM POINTS WITHIN GAUTENG TO TOURIST ATTRACTIONS WITHIN THE REPUBLIC OF SOUTH AFRICA AND RETURN. TIME TABLES : ON PRE-ARRANGED TRIPS. SERVICE CONDITIONS IMPOSED BY THE BOARD : 1. THIS OPERATING LICENCE IS SUBJECT TO ALL THE RELEVANT PROVISIONS OF THE GAUTENG PUBLIC PASSENGER ROAD TRANSPORT ACT 7 OF 2001, THE GAUTENG PUBLIC PASSENGER ROAD TRANSPORT REGULATIONS OF 2002, THE NATIONNAL LAND TRANSPORT TRANSITION ACT ACT 22 OF 2000, ROAD TRAFFIC ACT 93 OF 1996, REGULATION IN TERMS OF NATIONAL ROAD TRAFFIC ACT, 1996AND ALL THE RELEVANT LOCAL AUTHORITIES BY LAWS WITHIN APPLICANTS AREA OF OPERATION. 2.A VALID CERTIFICATE OF FITNESS (COF) MUST BE SUMBMITTED TO THE BOARD ON AN ANNUAL BASIS, ONE YEAR FROM THE DATE OF ISSUE. 3. THE PERMIT HOLDER SHALL HAVE PUBLIC PASSENGER INSURANCE TO THE VALUE DERTEMINED BY THE BOARD, WHICH SHALL BE VALID FOR THE DURATION OF THE OPERATING LICENCE. AFRICA. DERTEMINED BY THE BOARD, WHICH SHALL BE VALUE FASSENGER INSORANCE IN THE VALUE DERTEMINED BY THE BOARD, WHICH SHALL BE VALID FOR THE DURATION OF THE OPERATING LICENCE. 4. THE PUBLIC PASSENGER LIABILITY INSURACE SHALL BE AVAILABLE IN THE VEHICLE FOR INSPECTION AT ALL TIMES. 5. THE DISTIGUISHING MARK ISSUED WITH THE OPERATING LICENCE MUST BE DISPLAYED ON THE VEHICLE AT ALL TIMES IN THE MANNER PRESCRIBED. 6. THE DRIVER OF THE VEHICLE MUST BE IN POSSESSION OF A VALID PROFFESSIONAL DRIVING PERMIT (PRDP) 7. NO DAILY SCHEDULED SERVICES OPERATION IN ACCORDANCE WITH A WILL BE UNDERTATEN BY THE HOLDER OF THIS OPERATING LICENCE IN TERMS OF THIS AUTHORITY FROM ANY POINT REFERRED TO IN THE SAID AUTHORITY TO ANY OTHER POINT REFERRED TO HEREIN. 8. THE SAME TOURIST SHALL EMBARK AND DISEMBARK AT THE SAME POINT OF EMBARKING NOT WITHSTANDING THAT THE POINT OF EMBARKING MAY DIFFER FROM THE THE POINT REFERRED TO HEREIN. 9. THE TOURIST TRAVEL AS A GROUP AND THE TOURISTS COMPRISING SUCH A GROUP SHALL EMBARK AND DISEMBARK AS A GROUP AT THE SAME POINT OF EMBARKING NOT WITHSTANDING THAT THE POINT OF EMBARKING MAY DIFFER FROM THE SHALL EMBARK AND DISEMBARK AS A GROUP AT THE SAME POINT OF EMBARKING NOT WITHSTANDING THAT THE POINT OF EMBARKING MAY DIFFER FROM THE POINT OF SHALL EMBARK AND DISEMBARK AS A GROUP AT THE SAME POINT OF EMBARKING NOT WITHSTANDING THAT THE POINT OF EMBARKING MAY DIFFER FROM THE POINT OF EMBARKING . DISEMBARKING . WHEN TOURIST ARE CONVEYED THE DRIVER OF THE VEHICLE TO WHICH THIS OPERATING LICENCE RELATES OR ANY OTHER PERSON ACCOMPANYING THE TOURIST, FURNISHES SUCH TOURISTS WITH INFORMATION OR COMMENTS WITH REGARD TO ANY MATTER, SUCH A DRIVER OR ANY OTHER PERSON MUST BE REGISTERED AS A TOURIST GUIDE FOR THE RELEVANT GEOGRAPHICAL AREA IN WHICH THE CONVEYANCE TAKES PLACE OR BE REGISTERED AS A SPECIALIST TOUR GUIDE (SECTION 21 OF THE TOURISM ACT) TOUR GUIDE APPROPRIATE TO THAT AREA OR RELEVANT MATTER. 10.IN THE CASE OF A VEHICLE TRANSPORTING LESS THAN NINE PASSENGERS THE DRIVER CAN ALSO ACT AS THE TOUR GUIDE PROVIDED THAT HE/SHE IS OULLIFTED TO DO SO. DISEMBARKING DRIVER CAN ALSO QUALIFIED TO DO SO. 11. THE VEHICLE THAT WAS APPROVED FOR THE OPERATIONS SHALL NOT BE ALTERED WITHOUT THE BOARDS APPROVAL . 12. THE AUTHORITY AND CONDITIONS CONTAINED HEREIN MAY BE REVEIWED AT ANY TIME. ANY TIME. NOTE THESE CONDITIONS MUST BE DISPLAYED WITHIN THE VEHICLE AT ALL TIMES THE CONVEYANCE : CHARTER TYPE SERVICE NATIONAL ROUTE CODE BOARD CODE: DESTINATION : TO POINTS WITH A COMMON DESTINATION WITHIN THE BONDARIES OF THE REPUBLIC OF SOUTH AFRICA AND BACK TO POINTS WITHIN THE PROVINCE OF GAUTENG. GAUTENG. ORIGN: FROM POINTS SITUATED WITHIN THE PROVINCE OF GAUTENG. DESCRIPTION :TRIPS MUST BE BETWEEN POINTS SITUATED WITHIN THE PROVINCE GAUTENG TO POINTS WITH A COMMON DESTINATION WITHIN THE BOUNDARIES OF THJE REPUBLIC OF SOUTH AFRICA AND TRANSPORTING THE SAME GROUP BACK TO THE STARTING POINTS WITHIN THE PROVINCE OF GAUTENG. TIME TABLES :PRE-ARRANGED TRIPS. SERVICE CONDITIONS IMPOSED BY THE BOARD:

1.THIS OPERATING LICENCE IS SUBJECT TO ALL THE RELEVANT PROVISIONS OF THE GAUTENG PUBLIC PASSENGER ROAD TRANSPORT ACT 7 OF 2001, THE GAUTENG PUBLIC PASSENGERROAD TRANSPORT REGULATIONS OF 2002, THE NATIONAL LAND TRANSPORT TRANSITION ACT 22 OF 2000, NATIONAL ROAD TRAFFIC ACT 93 OF 1996, REGULATIONS IN TERMS OF NATIONAL ROAD TRAFFIC ACT , 1996 AND ALL THE RELEVENT LOCAL; AUTHORIES BY-LAWS WITHIN THE APPLICANTS AREA OF OPERATION. 2.A VALID CERTIFICATE OF FITNESS (COF)MUST BE SUBMITTED TO THE BOARD ON AN ANNUAL BASIS, THAT IS, ONE YEAR FROM THE DATE OF ISSUE. 3.THE VEHICLE THAT WAS APPROVED FOR THE OPERATIONS SHALL NOT BE ALTERED WITHOUT THE BOARDS APPROVAL. 4.THE PERMIT HOLDER SHALL HAVE PUBLIC PASSENGER LIABILITY INSURANCE TO THE VALUE DETERMINED BY THE BOARD, WHICH SHALL BE VALID FOR THE DURATION OF THE OPERATING LICENCE. VALUE DETERMINED BY THE BOARD, WHICH SHALL BE VALID FOR THE DURATION OF THE OPERATING LICENCE. 5.THE PUBLIC PASSENGER LIABILITY INSURANCE SHALL BE AVAILABLE IN THE VEHICLE GFOR INSPECTION AT ALL TIMES . 6.THE DISTINGUISHING MARK ISSUED WITH THE OPERATING LICENCE MUST BE DISPLAYED ON THE VEHICLE AT ALL TIMES IN THE MANNER PRESCRIBED 7.THE DRIVER OF THE VEHICLE MUST BE IN POSSESSION AF A VALID PROFESSIONAL DRIVING PERMIT (PRDP) 8.THIS SERVICE IS FOR THE CONVEYANCE OF GROUPS OF PASSENGERS ON PRE-ARRANGE TRIPS INCLUDING SPECIAL EVENTS WITH A CHAUFFER DRIVENVEHICLE. 9.A " SPECIAL EVENT" MEANS A CULTURAL ,MARRIAGE,FUNERALS,SPORTING(SUPPORTERS OR (SUPPORTERS OR PARTICIPANTS),RECREATIONAL EVENTS, OR ANY ENTERTAINTMENT, CONFERENCE,EXHIBITION OR SHOW, WHICH IS TO OCCUR OR BE HELD ON A SPECIFICDAY OR A NUMBER OF SPECIFIC CONECUTIVE DAYS AT A PREDETERMINED VENUE OR VENUES. 10. THE VEHICLE MUST BE MARKED IN THE PRESCRIBED MANNER. 11. IN THE CASE OF LONG DISTANCE SERVICE THE HOLDER MUST KEEP IN THE VEHICLE A COMPLETE PASSENGER LIST AS PRESCRIBED, NAMELY NAME OF PASSENGER, CONTACT PERSON, CONTACT NUMBER AND ADRESS. 12. THE AUTHORITY AND CONDITIONS CONTAINED HEREIN MAY BE REVIEWED AT ANY TIME NOTE : THESE CONDITIONS MUST BE DISPLAYED WITHIN THE VEHICLE AT ALL TIMES. OP.8387965. (2) SKILLS BOUTIQUE TRADING ID NO 200603402807. (3) DISTRICT: JOHANNESBURG. POSTAL ADDRESS: 08 HARRY STREET, DUNVEGAN, EDENVALE, 1609. (4) NEW APPLICATION. (5) 1 X 64 PASSENGERS. (6) THE CONVEYANCE OF OTHER. (7) AUTHORITY: THE CONVEYANCE: TOURISTS SERVICE NATIONAL ROUTE CODE : BOARD CODE: DESTINATION : TO ALL TOURRIST ATTRACTIONS WITHIN THE REPUBLIC OF SOUTH AFRICA. ORIGIN: FROM POINTS WITHIN GAUTENG. DESCRIPTION : TOURIST AND THEIR PERSONAL EFFECTS FROM POINTS WITHIN GAUTENG TO TOURIST ATTRACTIONS WITHIN THE REPUBLIC OF SOUTH AFRICA AND RETURN. TIME TABLES : ON PRE-ARRANGED TRIPS. SERVICE CONDITIONS IMPOSED BY THE BOARD : 1. THIS OPERATING LICENCE IS SUBJECT TO ALL THE RELEVANT PROVISIONS OF THE GAUTENG PUBLIC PASSENGER ROAD TRANSPORT ACT 7 OF 2001, THE GAUTENG PUBLIC PASSENGER ROAD TRANSPORT REGULATIONS OF 2002, THE NATIONNAL LAND TRANSPORT TRANSITION ACT ACT 22 OF 2000, ROAD TRAFFIC ACT 93 OF 1996, REGULATION IN TERMS OF NATIONAL ROAD TRAFFIC ACT, 1996AND ALL THE RELEVANT LOCAL AUTHORITIES BY LAWS WITHIN APPLICANTS AREA OF OPERATION. 2.A VALID CERTIFICATE OF FITNESS (COF) MUST BE SUMBMITTED TO THE BOARD ON AN ANNUAL BASIS, ONE YEAR FROM THE DATE OF ISSUE. 3. THE PERMIT HOLDER SHALL HAVE PUBLIC PASSENGER INSURANCE TO THE VALUE DERTEMINED BY THE BOARD, WHICH SHALL BE VALID FOR THE DURATION OF THE OPERATING LICENCE. AFRICA. OPERATING LICENCE. 4. THE PUBLIC PASSENGER LIABILITY INSURACE SHALL BE AVAILABLE IN THE VEHICLE FOR INSPECTION AT ALL TIMES. 5. THE DISTIGUISHING MARK ISSUED WITH THE OPERATING LICENCE MUST BE DISPLAYED ON THE VEHICLE AT ALL TIMES IN THE MANNER PRESCRIBED. 6. THE DRIVER OF THE VEHICLE MUST BE IN POSSESSION OF A VALID PROFFESSIONAL DRIVING PERMIT (PRDP) 7.NO DAILY SCHEDULED SERVICES OPERATION IN ACCORDANCE WITH A WILL BE UNDERTATEN BY THE HOLDER OF THIS OPERATING LICENCE IN TERMS OF THIS AUTHORITY FROM ANY POINT REFERRED TO IN THE SAID AUTHORITY TO ANY OTHER POINT REFERRED TO HEREIN. 8. THE SAME TOURIST SHALL EMBARK AND DISEMBARK AT THE SAME POINT OF EMBARKING NOT WITHSTANDING THAT THE POINT OF EMBARKING MAY DIFFER FROM THE THE POINT REFERRED TO HEREIN. 9. THE TOURIST TRAVEL AS A GROUP AND THE TOURISTS COMPRISING SUCH A GROUP SHALL EMBARK AND DISEMBARK AS A GROUP AT THE SAME POINT OF EMBARKING NOT WITHSTANDING THAT THE POINT OF EMBARKING MAY DIFFER FROM THE POINT OF EMBARKING NOT SHALL EMBARK AND DISEMBARK AS A GROUP AT THE SAME POINT OF EMBARKING NOT DISEMBARKING . OPERATING LICENCE SUCH A GROUP NOT DISEMBARKING WHEN TOURIST ARE CONVEYED THE DRIVER OF THE VEHICLE TO WHICH THIS

No. 35484 **91**

OPERATING LICENCE RELATES OR ANY OTHER PERSON ACCOMPANYING THE TOURIS' FURNISHES SUCH TOURISTS WITH INFORMATION OR COMMENTS WITH REGARD TO ANY MATTER, SUCH A DRIVER OR ANY OTHER PERSON MUST BE REGISTERED AS TOURIST GUIDE FOR THE RELEVANT GEOGRAPHICAL AREA IN WHICH THE CONVEYANCE TAKES PLACE OR BE REGISTERED AS A SPECIALIST TOUR GUIDE (SECTION 21 (THE TOURISM ACT) TOUR GUIDE APPROPRIATE TO THAT AREA OR RELEVANT MATTER. 10.IN THE CASE OF A VEHICLE TRANSPORTING LESS THAN NINE PASSENGERS THE DRIVER CAN ALSO ACT AS THE TOUR GUIDE PROVIDED THAT HE/SHE IS QUALIFIED TO DO SO. 11.THE VEHICLE THAT WAS ADDITING. ACCOMPANYING THE TOURIST, REGISTERED AS A (SECTION 21 OF 11.THE VEHICLE THAT WAS APPROVED FOR THE OPERATIONS SHALL NOT ALTERED WITHOUT THE BOARDS APPROVAL . 12. THE AUTHORITY AND ANY TIME. CONDITIONS CONTAINED HEREIN MAY BE REVEIWED AT TIME. NOTE THESE CONDITIONS MUST ΒE DISPLAYED WITHIN THE VEHICLE AT ALL TIMES THE CONVEYANCE : CHARTER TYPE SERVICE NATIONAL ROUTE CODE BOARD CODE: DESTINATION : TO POINTS WITH A COMMON DESTINATION WITHIN THE BONDARIES OF THE REPUBLIC OF SOUTH AFRICA AND BACK TO POINTS WITHIN THE PROVINCE OF THE REPOBLIC OF SOUTH AFRICA AND BACK TO POINTS WITHIN THE PROVINCE OF GAUTENG. ORIGN: FROM POINTS SITUATED WITHIN THE PROVINCE OF GAUTENG . DESCRIPTION :TRIPS MUST BE BETWEEN POINTS SITUATED WITHIN THE PROVINCE GAUTENG TO POINTS WITH A COMMON DESTINATION WITHIN THE BOUNDARIES OF THJE REPUBLIC OF SOUTH AFRICA AND TRANSPORTING THE SAME GROUP BACK TO THE STARTING POINTS WITHIN THE PROVINCE OF GAUTENG. TIME TABLES :PRE-ARRANGED TRIPS. SERVICE CONDITIONS IMPOSED BY THE BOARD: 1.THIS OPERATING LICENCE IS SUBJECT TO ALL THE RELEVANT PROVISIONS OF THE GAUTENG PUBLIC PASSENGER ROAD TRANSPORT ACT 7 OF 2001, THE GAUTENG PUBLIC PASSENGERROAD TRANSPORT REGULATIONS OF 2002, THE NATIONAL LAND TRANSPORT TRANSITION ACT 22 OF 2000, NATIONAL ROAD TRAFFIC ACT 93 OF 1996, REGULATIONS IN TERMS OF NATIONAL ROAD TRAFFIC ACT ,1996 AND ALL THE RELEVENT LOCAL; AUTHORIES BY-LAWS WITHIN THE APPLICANTS AREA OF OPERATION. 2.A VALID CERTIFICATE OF FITNESS (COF)MUST BE SUBMITTED TO THE BOARD ON AN ANNUAL BASIS, THAT IS, ONE YEAR FROM THE DATE OF ISSUE. 3.THE VEHICLE THAT WAS APPROVED FOR THE OPERATIONS SHALL NOT BE ALTERED WITHOUT THE BOARDS APPROVAL. 4.THE PERMIT HOLDER SHALL HAVE PUBLIC PASSENGER LIABILITY INSURANCE TO THE VALUE DETERMINED BY THE BOARD, WHICH SHALL BE VALUE FOR THE DURATION OF THE OPERATING LICENCE. GAUTENG OPERATING LICENCE. 5.THE PUBLIC PASSENGER LIABILITY INSURANCE SHALL BE AVAILABLE IN THE VEHICLE GFOR INSPECTION AT ALL TIMES . 6.THE DISTINGUISHING MARK ISSUED WITH THE OPERATING LICENCE MUST BE DISPLAYED ON THE VEHICLE AT ALL TIMES IN THE MANNER PRESCRIBED 7.THE DRIVER OF THE VEHICLE MUST BE IN POSSESSION AF A VALID PROFESSIONAL DRIVING PERMIT (PRDP) 8.THIS SERVICE IS FOR THE CONVEYANCE OF GROUPS OF PASSENGERS ON PRE-ARRANGE TRIPS INCLUDING SPECIAL EVENTS WITH A CHAUFFER DRIVENVEHICLE. 9.A - 12 SPECIAL EVENT" MEANS A CULTURAL ,MARRIAGE,FUNERALS,SPORTING(SUPPORTERS OR (SUPPORTERS OR PARTICIPANTS),RECREATIONAL EVENTS, OR ANY ENTERTAINTMENT, CONFERENCE,EXHIBITION OR SHOW, WHICH IS TO OCCUR OR BE HELD ON A SPECIFICDAY OR A NUMBER OF SPECIFIC CONECUTIVE DAYS AT A PREDETERMINED VENUE OR VENUES. 10.THE VEHICLE MUST BE MARKED IN THE PRESCRIBED MANNER. 11.IN THE CASE OF LONG DISTANCE SERVICE THE HOLDER MUST KEEP IN THE VEHICLE A COMPLETE PASSENGER LIST AS PRESCRIBED, NAMELY NAME OF PASSENGER, CONTACT PERSON, CONTACT NUMBER AND ADRESS. 12.THE AUTHORITY AND CONDITIONS CONTAINED HEREIN MAY BE REVIEWED AT ANY TIME NOTE : THESE CONDITIONS MUST BE DISPLAYED WITHIN THE VEHICLE AT ALL TIMES. OP.8387992. (2) NKOSI SC ID NO 8508155856085. (3) DISTRICT: JOHANNESBURG. POSTAL ADDRESS: NR-65A KRUGER STREET, VEREENIGING, VEREENIGING, 1930. (4) NEW APPLICATION. (5) 1 X 5 PASSENGERS. (6) THE CONVEYANCE OF TAXI PASSENGERS. (7) AUTHORITY: THE CONVEYANCE OF A METERED TAXI SERVICE: NATIONAL ROUTE CODE: BOARD POUTE CODE: BOARD ROUTE CODE: 8926277 DESTINATION: TO ANY WHERE IN THE REPUBLIC OF SOUTH AFRICA. ORIGIN : THE OPERATOR IS ALLOWED TO PICK UP FROM LESLEY STREET TAXI RANK IN VEREENIGING SEDIBENG METRO VEREENIGING SEDIBENG METRO IN GAUTENG PROVINCE AS THE RANKING/PARKING/HOLDING FACILITY. DESCRIPTION: MAY STAND FOR HIRE AT A RANK AS DEFINED ABOVE AND IS AVAILABLE FOR HIRE BY HAILING BY TELEPHONE OR OTHER COMMUNICATION IN SEDIBENG AREA TIME-TABLES: NOT APPLICABLE. SERVICE CONDITIONS IMPOSED BY THE BOARD: 1. THIS OPERATING LICENSE IS SUBJECT TO ALL PROVISIONS OF THE GAUTENG

PUBLIC PASSENGER ROAD TRANSPORT ACT 7 OF 2001, GAUTENG PUBLIC PASSENGER
ROAD TRANSPORT REGULATIONS OF 2002, THE NATIONAL LAND TRANSPORT TRANSITION
ACT22 OF 2000, NATIONAL ROAD TRAFFIC ACT3 OF 1996, REGULATIONS IN TERMS OF
NATIONAL ROAD TRAFFIC ACT 1996, ALL BY-LAWS RELEVANT TO THE LOCAL
AUTHORITIES WHERE THE OPERATOR OPERATES.
A VALID CERTIFICATE OF FITNESS (COF) MUST BE SUBMITTED TO THE BOARD.
SUCH A CERTIFICATE SHALL BE RE-EVALUATED ANNUALLY.
THE PERMIT HOLDER SHALL HAVE PUBLIC PASSENGER LIABILITY INSURANCE IN
SUCH A CERTIFICATE OF THE VERICUE OF PATTING LICENCE AND WHICH SHALL BE
VALID OF THE PERIOD OF THE OPERATING LICENCE AND WHICH SHALL BE
AVAILABLE IN THE VEHICLE FOR INSPECTION AT ALL TIMES.
THE DISTINGUISHING MARK ISSUED WITH THE OPERATING LICENCE MUST BE
DISPLAYED ON THE VEHICLE AT ALL TIMES IN THE MANNER PRESCRIBED.
THE OPERATOR ALLOWED TO OPERATE A PUBLIC TRANSPORT SERVICE BY MEANS OF A
MOTOR VEHICLE IS DESIGNED, OR LAWFULLY ADAPTED, IN COMPLIANCE WITH THE
NATIONAL ROAD TRAFFIC ACT. (ACT93 OF 1996), TO CARRY FEWER THAN (05) SEATED
PERSONS, INCLUDING THE DRIVER, WHERE THAT VEHICLE;
AVAILABLE FOR HIRE BY ALILING, BY TELEPHONE OR OTHERWISE;
MAY STAND FOR HIRE AT A RANK AS DEFINED ABOVE; AND
(C) IS EQUIPPED WITH A SEALED METER CALIBRATED TO THE SPECIFIC VEHICLE IN
USE, IN GOOD WORKING ORDER, FOR THE PURPOSE OF DETERMINING THE FARE PAYABLE
THEY CARRY THE SAME PASSENGERS TO AND FROM THEIR DESTINATIONS OF OR IF
THE VEHICLE MUST BE MARKED IN THE PRESCRIBED MANNER.
THE VEHICLE THAT WAS APPROVED FOR THE OPERATIONS MAY NOT BE ALTERED 8. THE VEHICLE MUST BE MARKED IN THE PRESCRIBED MANNER. 9. THE VEHICLE THAT WAS APPROVED FOR THE OPERATIONS MAY NOT BE ALTERED WITHOUT BOARD'S APPROVAL. 10. A METERED TAXI MAY BE OPERATED AT A FARE DETEREMINED BY THE METER IF THE FARE FOR THE PARTICULAR JOURNEY IS AGREED BEFORE THE JOURNEY BEGINS. 11. THE AUTHORITIES AND CONDITIONS CONTAINED HEREIN MAY BE REVIEWED AT ANY TIME. NOTE: THESE CONDITIONS MUST BE DISPLAYED WITHIN THE VEHICLE OP.8387999. (2) VUWANI TOURS AND TRANSFERS (PTY) LTD ID NO 201208316607. (3) DISTRICT: JOHANNESBURG. POSTAL ADDRESS: 789 DIEPKLOOF, EXTENTION, P O KHOTSO, PHASE, SOWETO, 1804. (4) NEW APPLICATION. (5) 1 X 5 PASSENGERS. (6) THE CONVEYANCE OF TOURISTS. (7) AUTHORITY: THE CONVEYANCE: TOURISTS SERVICE NATIONAL ROUTE CODE : BOARD CODE: DESTINATION : TO ALL TOURRIST ATTRACTIONS WITHIN THE REPUBLIC OF SOUTH AFRICA. ORIGIN: FROM POINTS WITHIN GAUTENG. DESCRIPTION : TOURIST AND THEIR PERSONAL EFFECTS FROM POINTS WITHIN GAUTENG TO TOURIST ATTRACTIONS WITHIN THE REPUBLIC OF SOUTH AFRICA AND RETURN. TIME TABLES : ON PRE-ARRANGED TRIPS. SERVICE CONDITIONS IMPOSED BY THE BOARD : 1. THIS OPERATING LICENCE IS SUBJECT TO ALL THE RELEVANT PROVISIONS OF THE GAUTENG PUBLIC PASSENGER ROAD TRANSPORT ACT 7 OF 2001, THE GAUTENG PUBLIC PASSENGER ROAD TRANSPORT REGULATIONS OF 2002, THE NATIONNAL LAND TRANSPORT TRANSITION ACT ACT 22 OF 2000, ROAD TRAFFIC ACT 93 OF 1996, REGULATION IN TERMS OF NATIONAL ROAD TRAFFIC ACT, 1996AND ALL THE RELEVANT LOCAL AUTHORITIES BY LAWS WITHIN APPLICANTS AREA OF OPERATION. 2.A VALID CERTIFICATE OF FITNESS (COF) MUST BE SUMBMITTED TO THE BOARD ON AN ANNUAL BASIS, ONE YEAR FROM THE DATE OF ISSUE. 3. THE PERMIT HOLDER SHALL HAVE PUBLIC PASSENGER INSURANCE TO THE VALUE DERTEMINED BY THE BOARD, WHICH SHALL BE VALID FOR THE DURATION OF THE OPERATING LICENCE. AFRICA. OPERATING LICENCE 4. THE PUBLIC PASSENGER LIABILITY INSURACE SHALL BE AVAILABLE IN THE VEHICLE FOR INSPECTION AT ALL TIMES. 5. THE DISTIGUISHING MARK ISSUED WITH THE OPERATING LICENCE MUST BE DISPLAYED ON THE VEHICLE AT ALL TIMES IN THE MANNER PRESCRIBED. 6. THE DRIVER OF THE VEHICLE MUST BE IN POSSESSION OF A VALID PROFFESSIONAL DRIVING PERMIT (PRDP) 7. NO DAILY SCHEDULED SERVICES OPERATION IN ACCORDANCE WITH A WILL BE UNDERTATEN BY THE HOLDER OF THIS OPERATING LICENCE IN TERMS OF THIS AUTHORITY FROM ANY POINT REFERRED TO IN THE SAID AUTHORITY TO ANY OTHER POINT REFERRED TO HEREIN. 8. THE SAME TOURIST SHALL EMBARK AND DISEMBARK AT THE SAME POINT OF EMBARKING NOT WITHSTANDING THAT THE POINT OF EMBARKING MAY DIFFER FROM THE THE POINT REFERRED TO HEREIN. 9. THE TOURIST TRAVEL AS A GROUP AND THE TOURISTS COMPRISING SUCH A GROUP SHALL EMBARK AND DISEMBARK AS A GROUP AT THE SAME POINT OF EMBARKING NOT WITHSTANDING THAT THE POINT OF EMBARKING MAY DIFFER FROM THE POINT OF DISEMBARKING . THE PUBLIC PASSENGER LIABILITY INSURACE SHALL BE AVAILABLE IN THE GROUP NOT DISEMBARKING WHEN TOURIST ARE CONVEYED THE DRIVER OF THE VEHICLE TO WHICH THIS

No. 35484 **93**

OPERATING LICENCE RELATES OR ANY OTHER PERSON ACCOMPANYING THE TOURIST FURNISHES SUCH TOURISTS WITH INFORMATION OR COMMENTS WITH REGARD TO ANY MATTER, SUCH A DRIVER OR ANY OTHER PERSON MUST BE REGISTERED AS TOURIST GUIDE FOR THE RELEVANT GEOGRAPHICAL AREA IN WHICH THE CONVEYANCE TAKES PLACE OR BE REGISTERED AS A SPECIALIST TOUR GUIDE (SECTION 21 O THE TOURISM ACT) TOUR GUIDE APPROPRIATE TO THAT AREA OR RELEVANT MATTER. 10.IN THE CASE OF A VEHICLE TRANSPORTING LESS THAN NINE PASSENGERS THE DRIVER CAN ALSO ACT AS THE TOUR GUIDE PROVIDED THAT HE/SHE IS QUALIFIED TO DO SO. 11.THE VEHICLE THAT WAS APPROVED FOR THE OPERATIONS SHALL NOT BE ALTERED WITHOUT THE BOARDS APPROVAL . 12.THE AUTHORITY AND CONDITIONS CONTAINED HEREIN MAY BE REVEIWED AT ANY TIME. ACCOMPANYING THE TOURIST, (SECTION 21 OF ANY TIME. NOTE THESE CONDITIONS MUST BE DISPLAYED WITHIN THE VEHICLE AT ALL TIMES OP.8388013. (2) JUSTTEBSA TECHNOLOGIES CC ID NO 200103957723. (3) DISTRICT: JOHANNESBURG. POSTAL ADDRESS: 49 ANN STREET, CLAYVILLE EAST, OLIFANTSFONTEIN, 1666. (4) NEW APPLICATION. (5) 1 X 16 PASSENGERS. (6) THE CONVEYANCE OF TOURISTS. (7) AUTHORITY: THE CONVEYANCE: TOURISTS SERVICE DISTRICT: NATIONAL ROUTE CODE : BOARD CODE: DESTINATION : TO ALL TOURRIST ATTRACTIONS WITHIN THE REPUBLIC OF SOUTH AFRICA. ORIGIN: FROM POINTS WITHIN GAUTENG. DESCRIPTION : TOURIST AND THEIR PERSONAL EFFECTS FROM POINTS WITHIN GAUTENG TO TOURIST ATTRACTIONS WITHIN THE REPUBLIC OF SOUTH AFRICA AND RETURN. TIME TABLES : ON PRE-ARRANGED TRIPS. SERVICE CONDITIONS IMPOSED BY THE BOARD : 1. THIS OPERATING LICENCE IS SUBJECT TO ALL THE RELEVANT PROVISIONS OF THE GAUTENG PUBLIC PASSENGER ROAD TRANSPORT ACT 7 OF 2001, THE GAUTENG PUBLIC PASSENGER ROAD TRANSPORT REGULATIONS OF 2002, THE NATIONNAL LAND TRANSPORT TRANSITION ACT ACT 22 OF 2000, ROAD TRAFFIC ACT 93 OF 1996, REGULATION IN TERMS OF NATIONAL ROAD TRAFFIC ACT, 1996AND ALL THE RELEVANT LOCAL AUTHORITIES BY LAWS WITHIN APPLICANTS AREA OF OPERATION. 2.A VALID CERTIFICATE OF FITNESS (COF) MUST BE SUMBMITTED TO THE BOARD ON AN ANNUAL BASIS, ONE YEAR FROM THE DATE OF ISSUE. 3. THE PERMIT HOLDER SHALL HAVE PUBLIC PASSENGER INSURANCE TO THE VALUE DERTEMINED BY THE BOARD, WHICH SHALL BE VALID FOR THE DURATION OF THE OPERATING LICENCE. 4. THE PUBLIC PASSENGER LIABILITY INSURACE SHALL BE AVAILABLE IN THE AFRICA. OPERATING LICENCE. 4. THE PUBLIC PASSENGER LIABILITY INSURACE SHALL BE AVAILABLE IN THE VEHICLE FOR INSPECTION AT ALL TIMES. 5. THE DISTIGUISHING MARK ISSUED WITH THE OPERATING LICENCE MUST BE DISPLAYED ON THE VEHICLE AT ALL TIMES IN THE MANNER PRESCRIBED. 6. THE DRIVER OF THE VEHICLE MUST BE IN POSSESSION OF A VALID PROFFESSIONAL DRIVING PERMIT (PRDP) 7.NO DAILY SCHEDULED SERVICES OPERATION IN ACCORDANCE WITH A WILL BE UNDERTATEN BY THE HOLDER OF THIS OPERATING LICENCE IN TERMS OF THIS AUTHORITY FROM ANY POINT REFERRED TO IN THE SAID AUTHORITY TO ANY OTHER POINT REFERRED TO HEREIN. 8. THE SAME TOURIST SHALL EMBARK AND DISEMBARK AT THE SAME POINT OF EMBARKING NOT WITHSTANDING THAT THE POINT OF EMBARKING MAY DIFFER FROM THE THE POINT REFERRED TO HEREIN. 9. THE TOURIST TRAVEL AS A GROUP AND THE TOURISTS COMPRISING SUCH A GROU SHALL EMBARK AND DISEMBARK AS A GROUP AT THE SAME POINT OF EMBARKING NO WITHSTANDING THAT THE POINT OF EMBARKING MAY DIFFER FROM THE POINT OF SHALL EMBARK AND DISEMBARK AS A GROUP AT THE SAME POINT OF EMBARKING NO WITHSTANDING THAT THE POINT OF EMBARKING MAY DIFFER FROM THE POINT OF DISEMBARKING . DIFFER FROM SUCH A GROUP NOT DISEMBARKING . WHEN TOURIST ARE CONVEYED THE DRIVER OF THE VEHICLE TO WHICH THIS OPERATING LICENCE RELATES OR ANY OTHER PERSON ACCOMPANYING THE TOURIST, FURNISHES SUCH TOURISTS WITH INFORMATION OR COMMENTS WITH REGARD TO ANY MATTER, SUCH A DRIVER OR ANY OTHER PERSON MUST BE REGISTERED AS A TOURIST GUIDE FOR THE RELEVANT GEOGRAPHICAL AREA IN WHICH THE CONVEYANCE TAKES PLACE OR BE REGISTERED AS A SPECIALIST TOUR GUIDE (SECTION 21 OF THE TOURISM ACT) TOUR GUIDE APPROPRIATE TO THAT AREA OR RELEVANT MATTER. 10. IN THE CASE OF A VEHICLE TRANSPORTING LESS THAN NINE PASSENGERS THE DRIVER CAN ALSO ACT AS THE TOUR GUIDE PROVIDED THAT HE/SHE IS QUALIFIED TO DO SO. 11. THE VEHICLE THAT WAS APPROVED FOR THE OPERATIONS SHALL NOT BE ALTERED WITHOUT THE BOARDS APPROVAL . 12. THE AUTHORITY AND CONDITIONS CONTAINED HEREIN MAY BE REVEIWED AT ANY TIME. NOTE THESE CONDITIONS MUST BE DISPLAYED WITHIN THE VEHICLE THE NOTE THESE CONDITIONS MUST BE DISPLAYED WITHIN THE VEHICLE. NOTE THESE CONDITIONS MUST BE DISPL THR CONVEYANCE : CHARTER TYPE SERVICE NATIONAL ROUTE CODE DISPLAYED WITHIN THE VEHICLE AT ALL TIMES BOARD CODE: DESTINATION : TO POINTS WITH A COMMON DESTINATION WITHIN THE BONDARIES OF THE REPUBLIC OF SOUTH AFRICA AND BACK TO POINTS WITHIN THE PROVINCE OF GAUTENG.

ORIGN: FROM POINTS SITUATED WITHIN THE PROVINCE OF GAUTENG . DESCRIPTION :TRIPS MUST BE BETWEEN POINTS SITUATED WITHIN THE PROVINCE GAUTENG TO POINTS WITH A COMMON DESTINATION WITHIN THE BOUNDARIES OF THJE REPUBLIC OF SOUTH AFRICA AND TRANSPORTING THE SAME GROUP BACK TO THE STARTING POINTS WITHIN THE PROVINCE OF GAUTENG. TIME TABLES :PRE-ARRANGED TRIPS. SERVICE CONDITIONS IMPOSED BY THE BOARD: 1.THIS OPERATING LICENCE IS SUBJECT TO ALL THE RELEVANT PROVISIONS OF THE GAUTENG PUBLIC PASSENGER ROAD TRANSPORT ACT 7 OF 2001, THE GAUTENG PUBLIC PASSENGERROAD TRANSPORT REGULATIONS OF 2002, THE NATIONAL LAND TRANSPORT TRANSITION ACT 22 OF 2000, NATIONAL ROAD TRAFFIC ACT 93 OF 1996, REGULATIONS IN TERMS OF NATIONAL ROAD TRAFFIC ACT ,1996 AND ALL THE RELEVENT LOCAL; AUTHORIES BY-LAWS WITHIN THE APPLICANTS AREA OF OPERATION. 2.A VALID CERTIFICATE OF FITNESS (COF)MUST BE SUBMITTED TO THE BOARD ON AN ANNUAL BASIS, THAT IS, ONE YEAR FROM THE DATE OF ISSUE. 3.THE VEHICLE THAT WAS APPROVED FOR THE OPERATIONS SHALL NOT BE ALTERED WITHOUT THE BOARDS APPROVAL. 4.THE PERMIT HOLDER SHALL HAVE PUBLIC PASSENGER LIABILITY INSURANCE TO THE VALUE DETERMINED BY THE BOARD, WHICH SHALL BE VALUE FOR THE DURATION OF THE OPERATING LICENCE. OPERATING LICENCE. 5. THE PUBLIC PASSENGER LIABILITY INSURANCE SHALL BE AVAILABLE IN THE VEHICLE GFOR INSPECTION AT ALL TIMES . 6. THE DISTINGUISHING MARK ISSUED WITH THE OPERATING LICENCE MUST BE DISPLAYED ON THE VEHICLE AT ALL TIMES IN THE MANNER PRESCRIBED 7. THE DRIVER OF THE VEHICLE MUST BE IN POSSESSION AF A VALID PROFESSIONAL DRIVING PERMIT (PRDP) 8. THIS SERVICE IS FOR THE CONVEYANCE OF GROUPS OF PASSENGERS ON PRE-ARRANGE TRIPS INCLUDING SPECIAL EVENTS WITH A CHAUFFER DRIVENVEHICLE. 9. A " OPERATING LICENCE SPECIAL EVENT" MEANS A CULTURAL , MARRIAGE, FUNERALS, SPORTING (SUPPORTERS OR (SUPPORTERS OR PARTICIPANTS), RECREATIONAL EVENTS, OR ANY ENTERTAINTMENT, CONFERENCE, EXHIBITION OR SHOW, WHICH IS TO OCCUR OR BE HELD ON A SPECIFICDAY OR A NUMBER OF SPECIFIC CONECUTIVE DAYS AT A PREDETERMINED VENUE OR VENUES. VENCE OR VENCES. 10.THE VEHICLE MUST BE MARKED IN THE PRESCRIBED MANNER. 11.IN THE CASE OF LONG DISTANCE SERVICE THE HOLDER MUST KEEP IN THE VEHICLE A COMPLETE PASSENGER LIST AS PRESCRIBED, NAMELY NAME OF PASSENGER, CONTACT PERSON, CONTACT NUMBER AND ADRESS. 12.THE AUTHORITY AND CONDITIONS CONTAINED HEREIN MAY BE REVIEWED AT ANY TIME NOTE : THESE CONDITIONS MUST BE DISPLAYED WITHIN THE VEHICLE AT ALL TIMES. OP.8388014. (2) MASHIMBYE F ID NO 5701140833086. (3) DISTRICT: JOHANNESBURG. POSTAL ADDRESS: 1010 MOLAPO, P.O MOROKA, SOWETO, 1818. NEW APPLICATION. (5) 1 X 15 PASSENGERS. (6) THE CONVEYANCE OF OTHER. 1818. AUTHORITY: THE CONVEYANCE : CHARTER TYPE SERVICE NATIONAL ROUTE CODE: BOAED CODE : DESTINATION: TO POINTS WITH A COMMON DESTINATION WITHIN THE BONDARIES OF THE REPUBLIC OF SOUTH AFRICA AND BACK TO POINTS WITHIN THE PROVINCE OF THE REPUBLIC OF SOUTH AFRICA AND BACK TO FOINTS WITHIN THE FROVINCE OF GAUTENG. ORIGIN : FROM POINTS SITUATED WITHIN THE PROVINCE OF GAUTENG. DESCRIPTION :TRIPS MUST BE BETWEEN POINTS SITUATED WITHIN THE PROVINCE GAUTENG TO POINTS WITH A COMMON DESTINATION WITHIN THE BOUNDARIES OF OF THE REPUBLIC OF SOUTH AFRICA AND TRANSPORTIN THE SAME GROUP BACK TO THE STARTING POINTS WITHIN THE PROVINCEOF GAUTENG. TIME TABLES:PRE-ARRANGED TRIPS . SERVICE CONDITIONS IMPOSED BY THE BOARD: 1.THIS OPERATING LICENCE IS SUBJECT TO ALL THE RELEVANT PROVISIONS OF THE GAUTENG PUBLIC PASSENGER ROAD TRANSPORT ACT 7 OF 2001,THE GAUTENG PUBLIC PASSENGER ROAD TRANSPORT REGULATIONS OF 2002,THE NATIONAL LAND TRANSPORT TRANSITION ACT 22 OF 2000,NATIONAL ROAD TRAFFIC ACT 93 OF 1996, REGULATIONS IN TERMS OF NATIONAL ROAD TRAFFIC ACT,1996 AND ALL THE RELEVANT LOCAL AUTHORIES BY LAWS WITHIN THE APPLICANTS AREA OF OPERATION. 2.A VALID CERTIFICATE OF FITNESS (COF) MUST BE SUBMITTED TO THE BOARD ON AN ANNUAL BASIS, THAT IS,ONE YEAR FROM THE DATE OF ISSUE. 3.THE VEHICLE THAT WAS APPROVED FOR THE OPERATIONS SHALL NOT BE ALTERED WITHOUT THE BOARGS APPROVAL. 4.THE PERMIT HOLDER SHALL HAVE PUBLIC PASSENGER LIABILITY INSURANCE TO THE VALUE DETERMINED BY THE BOARD, WHICH SHALL BE VALID FOR THE DUIRATION OF THE OPERATING LICENCE. GAUTENG. OPERATING LICENCE 5. THE PUBLIC PASSENGER LIABILITY INSURANCE SHALL BE AVAILBLE IN THE VEHICLE FOR INSPECTION AT ALL TIMES. 6. THE DISTINGUISHING MARK ISSUED WITH THE OPERATING LICENCE MUST BE DISPLAYED ON THE VEHICLE AT ALL TIMES IN THE MANNER PRESCRIBED. 7. THE DRIVER OF THE VEHICLE MUST BE IN POSSESSION OF A VALID PROFESSIONAL DRIVING PERMIT(PRDP).

No. 35484 **95**

8.THIS SERVICE IS FOR THE CONVEYANCE OF GROUPS OF PASSEBGERS ON PRE-ARRANGE TRIPS INCLUDING SPECIAL EVENTS WITH A CHAUFFER DRIVEN VEHICLE.
9.A "SPECIAL EVENT" MEANS A CULTURAL MARRIAGE, FUNERALS, RELIGIOUS, SPORTING (SUPPORTERS OR PARTICIPANTS), RECREATIONAL EVENT, OR ANY ENTERTAINTMENT, CONFERENCE. EXHIBITION OR SHOW, WHICH IS TO OCCUR OR BE HELD ON A SPECIFIC DAY OR A NUMBER OF SPECIFIC CONSECUTIVE DAYS AT A PREDETERMINED VENUE OR VENUES.
10.THE VEHICLE MUST BE MARKED IN THE PRESCRIBED MANNER.
11.IN THE CASE OF LONG DISTANCE SERVICE THE HOLDER MUST KEEP IN THE VEHICLE A COMPLETE PASSENGER LIST AS PRESCIBEB, NAMELY NAME OF PASSENGER, CONTACT PERSON, CONTACT NUMBER AND ADRRESS.
12.THE AUTHORITY AND CONDITIONS CONTAINED HEREIN MAY BE REVIEWED AT ANY TIME. TIME. NOTE: THESE CONDITIONS MUST BE DISPLAYED WITHIN THE VEHICLE AT ALL TIMES. OP.8388022. (2) PHASHA MC ID NO 6703105687084. (3) DISTRICT: JOHANNESBURG. POSTAL ADDRESS: K424 BOTLHABELA VILLAGE, TSUTSUMANE, I EAST BANK, 2090. (4) NEW APPLICATION. (5) 1 X 5 PASSENGERS. (6) THE CONVEYANCE OF TAXI PASSENGERS. (7) AUTHORITY: FAR THE CONVEYANCE OF A METERED TAXI SERVICE: NATIONAL ROUTE CODE: NATIONAL ROUTE CODE: BOARD ROUTE CODE: 8946617 DESTINATION: TO ANY WHERE IN THE REPUBLIC OF SOUTH AFRICA. ORIGIN : THE OPERATOR IS ALLOWED TO PICK UP FROM ANYWHERE IN JOHANNESBURG METRO AND SHALL USE GAUTRAIN STATION IN SANDTON. GAUTENG PROVINCE AS THE RANKING/PARKING/HOLDING FACILITY. DESCRIPTION: MAY STAND FOR HIRE AT A RANK AS DEFINED ABOVE AND IS AVAILABLE FOR HIRE BY HAILING BY TELEPHONE OR OTHER COMMUNICATION IN JOHANNESBURG FOR HIRE BY HAILING BY TELEPHONE OR OTHER COMMUNICATION IN JOHANNESBURG AREA TIME-TABLES: NOT APPLICABLE. SERVICE CONDITIONS IMPOSED BY THE BOARD: 1. THIS OPERATING LICENSE IS SUBJECT TO ALL PROVISIONS OF THE GAUTENG PUBLIC PASSENGER ROAD TRANSPORT ACT 7 OF 2001, GAUTENG PUBLIC PASSENGER ROAD TRANSPORT REGULATIONS OF 2002, THE MATIONAL LAND TRANSPORT TRANSITION ACT22 OF 2000, NATIONAL ROAD TRAFFIC ACT93 OF 1996, REGULATIONS IN TERMS OF NATIONAL ROAD TRAFFIC ACT 1996, ALL BY-LAWS RELEVANT TO THE LOCAL AUTHORITIES WHERE THE OPERATOR OPERATES. 2. A VALID CERTIFICATE OF FITNESS (COF) MUST BE SUBMITTED TO THE BOARD. SUCH A CERTIFICATE SHALL BE RE EVALUATED ANNUALLY. 3. THE PERMIT HOLDER SHALL HAVE PUBLIC PASSENGER LIABILITY INSURANCE IN SUCH AMOUNTS AS DETERMINED BY THE BOARD, WHICH SHALL BE VALID FOR THE DURATION OF THE PERIOD OF THE OPERATING LICENCE AND WHICH SHALL BE AVAILABLE IN THE VEHICLE FOR INSPECTION AT ALL TIMES. 4. THE DISTINGUISHING MARK ISSUED WITH THE OPERATING LICENCE MUST BE DISPLAYED ON THE VEHICLE AT ALL TIMES IN THE MANNER PRESCRIBED. 5. THE DERIVER OF THE VEHICLE MUST BE IN POSSESSION OF A VALID PROFESSIONAL DRIVING PERMIT (PRDP). 6. THE OPERATOR ALLOWED TO OPERATE A PUBLIC TRANSPORT SERVICE BY MEANS OF A MOTOR VEHICLE IS DESIGNED, OR LAWFULLY ADAPTED, IN COMPLIANCE WITH THE NATIONAL ROAD TRAFFIC ACT, (ACT93 OF 1996), TO CARRY FEWER THAN (05) SEATED PERSONS, INCLUDING THE DRIVER, WHERE THAT VEHICLE: (A) IS AVAILABLE FOR HIRE BY HAILING, BY TELEPHONE OR OTHERWISE; (B) MAY STAND FOR HIE PAT HEAR AS DEFINED ABOVE; AND (C) IS EQUIPPED WITH A SEALED METER CALIBRATED TO THE SPECIFIC VEHICLE IN USE, IN GOOD WORKING ORDER, FOR THE PURPOSE OF DETERMINING THE FARE PAYABLE 7. METERED TAXIS MAY LEAVE THEIR DEFINED AREAS OF OPERATING IF: > THEY CARRY THE SAME PASSENGERS TO AND FROM THEIR DESTINATIONS OF OR IF > THEY CARRY THE SAME PASSENGERS TO AND FROM THEIR DESTINATIONS OF OR IF > THEY CARRY THE SAME PASSENGERS TO AND FROM THEIR DESTINATIONS OF OR IF > THEY VEHICLE MUST BE MARKED IN THE PRESCRIBED MANNER. AREA 10. A METERED TAXI MAY BE OPERATED AT A FARE DETEREMINED BY THE METER IF THE FARE FOR THE PARTICULAR JOURNEY IS AGREED BEFORE THE JOURNEY BEGINS. 11. THE AUTHORITIES AND CONDITIONS CONTAINED HEREIN MAY BE REVIEWED AT ANY 11. TIME. NOTE: THESE CONDITIONS MUST BE DISPLAYED WITHIN THE VEHICLE OP.8388033. (2) MASHININI TT ID NO 5705205737082. (3) DISTRICT: JOHANNESBURG. POSTAL ADDRESS: 5982 MNGWAZA STREET, DAVEYTON, DAVEYTON, 1520. (4) NEW APPLICATION. (5) 1 X 15 PASSENGERS. (6) THE CONVEYANCE OF ORGANISED PARTIES. (7) AUTHORITY: THE CONVEYANCE : CHARTER TYPE SERVICE NATIONAL ROUTE CODE: BOAED CODE : DESTINATION: TO POINTS WITH A COMMON DESTINATION WITHIN THE BONDARIES OF THE REPUBLIC OF SOUTH AFRICA AND BACK TO POINTS WITHIN THE PROVINCE OF ORIGIN : FROM POINTS SITUATED WITHIN THE PROVINCE OF GAUTENG.

DESCRIPTION :TRIPS MUST BE BETWEEN POINTS SITUATED WITHIN THE PROVINCE GAUTENG TO POINTS WITH A COMMON DESTINATION WITHIN THE BOUNDARIES OF OI THE REPUBLIC OF SOUTH AFRICA AND TRANSPORTIN THE SAME GROUP BACK TO THE STARTING POINTS WITHIN THE PROVINCEOF GAUTENG. TIME TABLES:PRE-ARRANGED TRIPS . SERVICE CONDITIONS IMPOSED BY THE BOARD: OF TIME TABLES: PRE-ARRANGED TRIPS . SERVICE CONDITIONS IMPOSED BY THE BOARD: 1.THIS OPERATING LICENCE IS SUBJECT TO ALL THE RELEVANT PROVISIONS OF THE GAUTENG PUBLIC PASSENGER ROAD TRANSPORT ACT 7 OF 2001, THE GAUTENG PUBLIC PASSENGER ROAD TRANSPORT REGULATIONS OF 2002, THE NATIONAL LAND TRANSPORT TRANSITION ACT 22 OF 2000, NATIONAL ROAD TRAFFIC ACT 93 OF 1996, REGULATIONS IN TERMS OF NATIONAL ROAD TRAFFIC ACT, 1996 AND ALL THE RELEVANT LOCAL AUTHORIES BY-LAWS WITHIN THE APPLICANTS AREA OF OPERATION. 2.A VALID CERTIFICATE OF FITNESS (COF) MUST BE SUBMITTED TO THE BOARD ON AN ANNUAL BASIS, THAT IS, ONE YEAR FROM THE DATE OF ISSUE. 3.THE VEHICLE THAT WAS APPROVED FOR THE OPERATIONS SHALL NOT BE ALTERED WITHOUT THE BOARGS APPROVAL. 4.THE PERMIT HOLDER SHALL HAVE PUBLIC PASSENGER LIABILITY INSURANCE TO THE VALUE DETERMINED BY THE BOARD, WHICH SHALL BE VALID FOR THE DUIRATION OF THE OPERATING LICENCE. OPERATING LICENCE. 5.THE PUBLIC PASSENGER LIABILITY INSURANCE SHALL BE AVAILBLE IN THE VEHICLE FOR INSPECTION AT ALL TIMES. FOR INSPECTION AT ALL TIMES. 6. THE DISTINGUISHING MARK ISSUED WITH THE OPERATING LICENCE MUST BE DISPLAYED ON THE VEHICLE AT ALL TIMES IN THE MANNER PRESCRIBED. 7. THE DRIVER OF THE VEHICLE MUST BE IN POSSESSION OF A VALID PROFESSIONAL DRIVING PERMIT(PRDP). 8. THIS SERVICE IS FOR THE CONVEYANCE OF GROUPS OF PASSEBGERS ON PRE-ARRANGE TRIPS INCLUDING SPECIAL EVENTS WITH A CHAUFFER DRIVEN VEHICLE. 9. A "SPECIAL EVENT" MEANS A CULTURAL.MARRIAGE, FUNERALS, RELIGIOUS, SPORTING (SUPPORTERS OR PARTICIPANTS), RECREATIONAL EVENT, OR ANY ENTERTAINTMENT, CONFERENCE.EXHIBITION OR SHOW, WHICH IS TO OCCUR OR BE HELD ON A SPECIFIC DAY OF A NUMBER OF SPECIFIC CONSECUTIVE DAYS AT A ENTERTAINTMENT, CONFERENCE.EXHIBITION OR SHOW, WHICH IS TO OCCUR OR BE HELD ON A SPECIFIC DAY OR A NUMBER OF SPECIFIC CONSECUTIVE DAYS AT A PREDETERMINED VENUE OR VENUES. 10.THE VEHICLE MUST BE MARKED IN THE PRESCRIBED MANNER. 11.IN THE CASE OF LONG DISTANCE SERVICE THE HOLDER MUST KEEP IN THE VEHICLE A COMPLETE PASSENGER LIST AS PRESCIBEB, NAMELY NAME OF PASSENGER, CONTACT PERSON, CONTACT NUMBER AND ADRRESS. 12.THE AUTHORITY AND CONDITIONS CONTAINED HEREIN MAY BE REVIEWED AT ANY TIME TIME. NOTE: THESE CONDITIONS MUST BE DISPLAYED WITHIN THE VEHICLE AT ALL TIMES. OP.8388094. (2) ZAKIZOKO TRADING ENTERPRISE 6 ID NO 200907463023. (3 DISTRICT: JOHANNESBURG. POSTAL ADDRESS: 17 ROBBEN STREET UNIT 38, VILLA ROSA, GROENEWDIE, BOKSBURG, 1459. (4) NEW APPLICATION. (5) 1 X 14 PASSENGERS. (6) THE CONVEYANCE OF OTHER. (7) AUTHORITY: THE CONVEYANCE: TOURISTS SERVICE NATIONAL ROUTE CODE : BOARD CODE: DESTINATION (TO ANY TOURSE) (3) DESTINATION : TO ALL TOURRIST ATTRACTIONS WITHIN THE REPUBLIC OF SOUTH AFRICA. ORIGIN: FROM POINTS WITHIN GAUTENG. DESCRIPTION : TOURIST AND THEIR PERSONAL EFFECTS FROM POINTS WITHIN GAUTENG TO TOURIST ATTRACTIONS WITHIN THE REPUBLIC OF SOUTH AFRICA AND RETURN. TIME TABLES : ON PRE-ARRANGED TRIPS. SERVICE CONDITIONS IMPOSED BY THE BOARD : 1. THIS OPERATING LICENCE IS SUBJECT TO ALL THE RELEVANT PROVISIONS OF THE GAUTENG PUBLIC PASSENGER ROAD TRANSPORT ACT 7 OF 2001, THE GAUTENG PUBLIC PASSENGER ROAD TRANSPORT REGULATIONS OF 2002, THE NATIONNAL LAND TRANSPORT TRANSITION ACT ACT 22 OF 2000, ROAD TRAFFIC ACT 93 OF 1996, REGULATION IN TERMS OF NATIONAL ROAD TRAFFIC ACT, 1996AND ALL THE RELEVANT LOCAL AUTHORITIES BY LAWS WITHIN APPLICANTS AREA OF OPERATION. 2.A VALID CERTIFICATE OF FITNESS (COF) MUST BE SUMBMITTED TO THE BOARD ON AN ANNUAL BASIS, ONE YEAR FROM THE DATE OF ISSUE. 3. THE PERMIT HOLDER SHALL HAVE PUBLIC PASSENGER INSURANCE TO THE VALUE DERTEMINED BY THE BOARD, WHICH SHALL BE VALID FOR THE DURATION OF THE OPERATING LICENCE. AFRICA. OPERATING LICENCE THE PUBLIC PASSENGER LIABILITY INSURACE SHALL BE AVAILABLE 4. IN THE 4. THE PUBLIC PASSENGER LIABILITY INSURACE SHALL BE AVAILABLE IN VEHICLE FOR INSPECTION AT ALL TIMES. 5.THE DISTIGUISHING MARK ISSUED WITH THE OPERATING LICENCE MUS DISPLAYED ON THE VEHICLE AT ALL TIMES IN THE MANNER PRESCRIBED. 6. THE DRIVER OF THE VEHICLE MUST BE IN POSSESSION OF A VALID PROFFESSIONAL DRIVING PERMIT (PRDP) MUST BE PROFFESSIONAL DRIVING PERMIT (PRDP) 7.NO DAILY SCHEDULED SERVICES OPERATION IN ACCORDANCE WITH A WILL BE UNDERTATEN BY THE HOLDER OF THIS OPERATING LICENCE IN TERMS OF THIS AUTHORITY FROM ANY POINT REFERRED TO IN THE SAID AUTHORITY TO ANY OTHER POINT REFERRED TO HEREIN. 8.THE SAME TOURIST SHALL EMBARK AND DISEMBARK AT THE SAME POINT OF EMBARKING NOT WITHSTANDING THAT THE POINT OF EMBARKING MAY DIFFER FROM THE THE POINT REFERRED TO HEREIN.

No. 35484 97

9. THE TOURIST TRAVEL AS A GROUP AND THE TOURISTS COMPRISING SUCH A GROUP SHALL EMBARK AND DISEMBARK AS A GROUP AT THE SAME POINT OF EMBARKING NOT WITHSTANDING THAT THE POINT OF EMBARKING MAY DIFFER FROM THE POINT OF DISEMBARKING DISEMBARKING . WHEN TOURIST ARE CONVEYED THE DRIVER OF THE VEHICLE TO WHICH THIS OPERATING LICENCE RELATES OR ANY OTHER PERSON ACCOMPANYING THE TOURIST, FURNISHES SUCH TOURISTS WITH INFORMATION OR COMMENTS WITH REGARD TO ANY MATTER, SUCH A DRIVER OR ANY OTHER PERSON MUST BE REGISTERED AS A TOURIST GUIDE FOR THE RELEVANT GEOGRAPHICAL AREA IN WHICH THE CONVEYANCE TAKES PLACE OR BE REGISTERED AS A SPECIALIST TOUR GUIDE (SECTION 21 OF THE TOURISM ACT) TOUR GUIDE APPROPRIATE TO THAT AREA OR RELEVANT MATTER. 10.IN THE CASE OF A VEHICLE TRANSPORTING LESS THAN NINE PASSENGERS THE DRIVER CAN ALSO ACT AS THE TOUR GUIDE PROVIDED THAT HE/SHE IS QUALIFIED TO DO SO. 11.THE VEHICLE THAT WAS APPROVED FOR THE OPERATIONS SHALL NOT BE ALTERED WITHOUT THE BOARDS APPROVAL . 12.THE AUTHORITY AND CONDITIONS CONTAINED HEREIN MAY BE REVEIWED AT ANY TIME. NOTE THESE CONDITIONS MUST BE DISPL THR CONVEYANCE : CHARTER TYPE SERVICE NATIONAL ROUTE CODE DISPLAYED WITHIN THE VEHICLE AT ALL TIMES BOARD CODE: DESTINATION : TO POINTS WITH A COMMON DESTINATION WITHIN THE BONDARIES OF THE REPUBLIC OF SOUTH AFRICA AND BACK TO POINTS WITHIN THE PROVINCE OF GAUTENG. GAUTENG. ORIGN: FROM POINTS SITUATED WITHIN THE PROVINCE OF GAUTENG. DESCRIPTION :TRIPS MUST BE BETWEEN POINTS SITUATED WITHIN THE PROVINCE GAUTENG TO POINTS WITH A COMMON DESTINATION WITHIN THE BOUNDARIES OF THJE REPUBLIC OF SOUTH AFRICA AND TRANSPORTING THE SAME GROUP BACK TO THE STARTING POINTS WITHIN THE PROVINCE OF GAUTENG. TIME TABLES :PRE-ARRANGED TRIPS. SERVICE CONDITIONS IMPOSED BY THE BOARD. TIME TABLES :PRE-ARRANGED TRIPS. SERVICE CONDITIONS IMPOSED BY THE BOARD: 1.THIS OPERATING LICENCE IS SUBJECT TO ALL THE RELEVANT PROVISIONS OF THE GAUTENG PUBLIC PASSENGER ROAD TRANSPORT ACT 7 OF 2001, THE GAUTENG PUBLIC PASSENGERROAD TRANSPORT REGULATIONS OF 2002, THE NATIONAL LAND TRANSPORT TRANSITION ACT 22 OF 2000, NATIONAL ROAD TRAFFIC ACT 93 OF 1996, REGULATIONS IN TERMS OF NATIONAL ROAD TRAFFIC ACT , 1996 AND ALL THE RELEVENT LOCAL; AUTHORIES BY-LAWS WITHIN THE APPLICANTS AREA OF OPERATION. 2.A VALID CERTIFICATE OF FITNESS (COF)MUST BE SUBMITTED TO THE BOARD ON AN ANNUAL BASIS, THAT IS, ONE YEAR FROM THE DATE OF ISSUE. 3.THE VEHICLE THAT WAS APPROVED FOR THE OPERATIONS SHALL NOT BE ALTERED WITHOUT THE BOARDS APPROVAL. 4.THE PERMIT HOLDER SHALL HAVE PUBLIC PASSENGER LIABILITY INSURANCE TO THE VALUE DETERMINED BY THE BOARD, WHICH SHALL BE VALID FOR THE DURATION OF THE VALUE DETERMINED BY THE BOARD, WHICH SHALL BE VALID FOR THE DURATION OF THE OPERATING LICENCE. 5. THE PUBLIC PASSENGER LIABILITY INSURANCE SHALL BE AVAILABLE IN THE VEHICLE GFOR INSPECTION AT ALL TIMES . 6. THE DISTINGUISHING MARK ISSUED WITH THE OPERATING LICENCE MUST BE DISPLAYED ON THE VEHICLE AT ALL TIMES IN THE MANNER PRESCRIBED 7. THE DRIVER OF THE VEHICLE MUST BE IN POSSESSION AF A VALID PROFESSIONAL DRIVING PERMIT (PRDP) 8. THIS SERVICE IS FOR THE CONVEYANCE OF GROUPS OF PASSENGERS ON PRE-ARRANGE TRIPS INCLUDING SPECIAL EVENTS WITH A CHAUFFER DRIVENVEHICLE. 9.A SPECIAL EVENT" MEANS A CULTURAL ,MARRIAGE,FUNERALS,SPORTING(SUPPORTERS OR (SUPPORTERS OR PARTICIPANTS),RECREATIONAL EVENTS ,OR ANY ENTERTAINTMENT ,CONFERENCE,EXHIBITION OR SHOW ,WHICH IS TO OCCUR OR BE HELD ON A SPECIFICDAY OR A NUMBER OF SPECIFIC CONECUTIVE DAYS AT A PREDETERMINED VENUE OR VENUES. VENCE OR VENCES. 10.THE VEHICLE MUST BE MARKED IN THE PRESCRIBED MANNER. 11.IN THE CASE OF LONG DISTANCE SERVICE THE HOLDER MUST KEEP IN THE VEHICLE A COMPLETE PASSENGER LIST AS PRESCRIBED, NAMELY NAME OF PASSENGER, CONTACT PERSON, CONTACT NUMBER AND ADRESS. 12.THE AUTHORITY AND CONDITIONS CONTAINED HEREIN MAY BE REVIEWED AT ANY TIME NOTE : THESE CONDITIONS MUST BE DISPLAYED WITHIN THE VEHICLE AT ALL TIMES. OP.8388096. (2) MSIBI MM ID NO 5208210299081. (3) DISTRICT: JOHANNESBURG. POSTAL ADDRESS: 78 EMFIHENSI SECTION, TEMBISA, 1628. (4 NEW APPLICATION. (5) 1 X 14 PASSENGERS. (6) THE CONVEYANCE OF OTHER. (4) AUTHORITY: THE CONVEYANCE : CHARTER TYPE SERVICE NATIONAL ROUTE CODE: BOAED CODE : DESTINATION: TO POINTS WITH A COMMON DESTINATION WITHIN THE BONDARIES OF THE REPUBLIC OF SOUTH AFRICA AND BACK TO POINTS WITHIN THE PROVINCE OF GAUTENG.

ORIGIN : FROM POINTS SITUATED WITHIN THE PROVINCE OF GAUTENG.

DESCRIPTION :TRIPS MUST BE BETWEEN POINTS SITUATED WITHIN THE PROVINCE GAUTENG TO POINTS WITH A COMMON DESTINATION WITHIN THE BOUNDARIES OF OF THE REPUBLIC OF SOUTH AFRICA AND TRANSPORTIN THE SAME GROUP BACK TO THE STARTING POINTS WITHIN THE PROVINCEOF GAUTENG. TIME TABLES:PRE-ARRANGED TRIPS . SERVICE CONDITIONS IMPOSED BY THE BOARD: 1.THIS OPERATING LICENCE IS SUBJECT TO ALL THE RELEVANT PROVISIONS OF THE GAUTENG PUBLIC PASSENGER ROAD TRANSPORT ACT 7 OF 2001, THE GAUTENG PUBLIC PASSENGER ROAD TRANSPORT REGULATIONS OF 2002, THE NATIONAL LAND TRANSPORT TRANSITION ACT 22 OF 2000, NATIONAL ROAD TRAFFIC ACT 93 OF 1996, REGULATIONS IN TERMS OF NATIONAL ROAD TRAFFIC ACT, 1996 AND ALL THE RELEVANT LOCAL AUTHORIES BY-LAWS WITHIN THE APPLICANTS AREA OF OPERATION. 2.A VALID CERTIFICATE OF FITNESS (COF) MUST BE SUBMITTED TO THE BOARD ON AN ANNUAL BASIS, THAT IS, ONE YEAR FROM THE DATE OF ISSUE. 3.THE VEHICLE THAT WAS APPROVED FOR THE OPERATIONS SHALL NOT BE ALTERED WITHOUT THE BOARGS APPROVAL. 4.THE PERMIT HOLDER SHALL HAVE PUBLIC PASSENGER LIABILITY INSURANCE TO THE VALUE DETERMINED BY THE BOARD, WHICH SHALL BE VALID FOR THE DUIRATION OF THE OPERATING LICENCE. OPERATING LICENCE. 5.THE PUBLIC PASSENGER LIABILITY INSURANCE SHALL BE AVAILBLE IN THE VEHICLE FOR INSPECTION AT ALL TIMES. 6.THE DISTINGUISHING MARK ISSUED WITH THE OPERATING LICENCE MUST BE DISPLAYED ON THE VEHICLE AT ALL TIMES IN THE MANNER PRESCRIBED. 7.THE DRIVER OF THE VEHICLE MUST BE IN POSSESSION OF A VALID PROFESSIONAL 7. THE DRIVER OF THE VEHICLE MUST BE IN POSSESSION OF A VALID PROFESSIONAL DRIVING PERMIT(PRDP). 8. THIS SERVICE IS FOR THE CONVEYANCE OF GROUPS OF PASSEBGERS ON PRE-ARRANGE TRIPS INCLUDING SPECIAL EVENTS WITH A CHAUFFER DRIVEN VEHICLE. 9. A "SPECIAL EVENT" MEANS A CULTURAL MARRIAGE, FUNERALS, RELIGIOUS, SPORTING (SUPPORTERS OR PARTICIPANTS), RECREATIONAL EVENT, OR ANY ENTERTAINTMENT, CONFERENCE.EXHIBITION OR SHOW, WHICH IS TO OCCUR OR BE HELD ON A SPECIFIC DAY OR A NUMBER OF SPECIFIC CONSECUTIVE DAYS AT A PREDETERMINED VENUE OR VENUES. 10. THE VEHICLE MUST BE MARKED IN THE PRESCRIBED MANNER. 11. IN THE CASE OF LONG DISTANCE SERVICE THE HOLDER MUST KEEP IN THE VEHICLE A COMPLETE PASSENGER LIST AS PRESCIBED, NAMELY NAME OF PASSENGER, CONTACT PERSON, CONTACT NUMBER AND ADRRESS. 12. THE AUTHORITY AND CONDITIONS CONTAINED HEREIN MAY BE REVIEWED AT ANY TIME. TIME. NOTE: THESE CONDITIONS MUST BE DISPLAYED WITHIN THE VEHICLE AT ALL TIMES. STAFF TRANSPORT ROUTE FOR TEMBISA AFTERN PICK UP POINT MORN NIGHT 04H20 MFIHLWENI 12H1520H15 BRAIANS CHICKEN 04H25 12H22 20H20 EMDLULWINI 04H30 12H22 20H23 EMQANSA CALTEX GARAGE 04H38 12H26 20H28 EMRITINI 04H45 12H28 20H30 EDIBENG 04H46 12H32 20H35 HOSPITAL VIEW 04H50 12H36 20H35 STRAIGHTLINE AREAS TSHEPO 04H55 12H40 20H38 05H00 12H45 20H43 PLAZA 12H45 20H45 CHICKEN LINKEN SWAZI INN MTHEWUNG 12H48 20H47 **12H50** 20H49 12H53 KGATLAPHIN 20H52 DAYENI 12H56 20H55 IVORY PARK AREA SHOPPING CENTRE 04H20 12H15 20H15 04H25 12H17 20H18 EXT15 EXT3 04H28 12H20 20H20 EXT9 04H32 12H25 20H25 EXT2 12H30 04H40 20H28 EXT10 INGWE STREET 04H43 12H32 20H31 MIDRAND AREA 04H45 R21 ROAD 12H35 20H33 WINNIE MANDELA 04HJ

OP.8388123. (2) BOTLHOKO TJ ID NO 6207085839087. (3) DISTRICT: JOHANNESBURG. POSTAL ADDRESS: 1246 DENGE STREET, DAVEYTON, DAVEYTON, 1520. (4) NEW APPLICATION. (5) 1 X 13 PASSENGERS. (6) THE CONVEYANCE OF ORGANISED PARTIES. (7) AUTHORITY: THE CONVEYANCE : CHARTER TYPE SERVICE NATIONAL ROUTE CODE: BOAED CODE :

BOAED CODE : DESTINATION: TO POINTS WITH A COMMON DESTINATION WITHIN THE BONDARIES OF THE REPUBLIC OF SOUTH AFRICA AND BACK TO POINTS WITHIN THE PROVINCE OF GAUTENG. ORIGIN : FROM POINTS SITUATED WITHIN THE PROVINCE OF GAUTENG. DESCRIPTION :TRIPS MUST BE BETWEEN POINTS SITUATED WITHIN THE PROVINCE GAUTENG TO POINTS WITH A COMMON DESTINATION WITHIN THE BOUNDARIES OF OF THE REPUBLIC OF SOUTH AFRICA AND TRANSPORTIN THE SAME GROUP BACK TO THE STARTING POINTS WITHIN THE PROVINCEOF GAUTENG. TIME TABLES:PRE-ARRANGED TRIPS . SERVICE CONDITIONS IMPOSED BY THE BOARD: 1.THIS OPERATING LICENCE IS SUBJECT TO ALL THE RELEVANT PROVISIONS OF THE GAUTENG PUBLIC PASSENGER ROAD TRANSPORT ACT 7 OF 2001, THE GAUTENG PUBLIC PASSENGER ROAD TRANSPORT REGULATIONS OF 2002, THE NATIONAL LAND TRANSPORT TRANSITION ACT 22 OF 2000, NATIONAL ROAD TRAFFIC ACT 93 OF 1996, REGULATIONS IN TERMS OF NATIONAL ROAD TRAFFIC ACT, 1996 AND ALL THE RELEVANT LOCAL AUTHORIES BY-LAWS WITHIN THE APPLICANTS AREA OF OPERATION. 2.A VALID CERTIFICATE OF FITNESS (COF) MUST BE SUBMITTED TO THE BOARD ON AN ANNUAL BASIS, THAT IS, ONE YEAR FROM THE DATE OF ISSUE. 3.THE VEHICLE THAT WAS APPROVED FOR THE OPERATIONS SHALL NOT BE ALTERED WITHOUT THE BOARGS APPROVAL. 4.THE PERMIT HOLDER SHALL HAVE PUBLIC PASSENGER LIABILITY INSURANCE TO THE VALUE DETERMINED BY THE BOARD, WHICH SHALL BE VALID FOR THE DUIRATION OF THE OPERATING LICENCE. GAUTENG. OPERATING LICENCE. 5. THE PUBLIC PASSENGER LIABILITY INSURANCE SHALL BE AVAILBLE IN THE VEHICLE FOR INSPECTION AT ALL TIMES. 6.THE DISTINGUISHING MARK ISSUED WITH THE OPERATING LICENCE MUST BE DISPLAYED ON THE VEHICLE AT ALL TIMES IN THE MANNER PRESCRIBED. 7.THE DRIVER OF THE VEHICLE MUST BE IN POSSESSION OF A VALID PROFESSIONAL DRIVING PERMIT (PRDP). DRIVING PERMIT (PRDP). 8.THIS SERVICE IS FOR THE CONVEYANCE OF GROUPS OF PASSEBGERS ON PRE-ARRANGE TRIPS INCLUDING SPECIAL EVENTS WITH A CHAUFFER DRIVEN VEHICLE. 9.A "SPECIAL EVENT" MEANS A CULTURAL.MARRIAGE, FUNERALS, RELIGIOUS, SPORTING (SUPPORTERS OR PARTICIPANTS), RECREATIONAL EVENT, OR ANY ENTERTAINTMENT, CONFERENCE.EXHIBITION OR SHOW, WHICH IS TO OCCUR OR BE HELD ON A SPECIFIC DAY OR A NUMBER OF SPECIFIC CONSECUTIVE DAYS AT A PREDETERMINED VENUE OR VENUES. 10.THE VEHICLE MUST BE MARKED IN THE PRESCRIBED MANNER. 11.IN THE CASE OF LONG DISTANCE SERVICE THE HOLDER MUST KEEP IN THE VEHICLE A COMPLETE PASSENGER LIST AS PRESCIBED, NAMELY NAME OF PASSENGER, CONTACT PERSON, CONTACT NUMBER AND ADRRESS. 12.THE AUTHORITY AND CONDITIONS CONTAINED HEREIN MAY BE REVIEWED AT ANY TIME. TIME. NOTE: THESE CONDITIONS MUST BE DISPLAYED WITHIN THE VEHICLE AT ALL TIMES. OP.8388130. (2) MATHONSI FM ID NO 7207070772086. (3) DISTRICT: JOHANNESBURG. POSTAL ADDRESS: 143 EXTENTION 7, VOSLOORUS, VOSLOORUS, 1475. (4) NEW APPLICATION. (5) 1 X 13 PASSENGERS. (6) THE CONVEYANCE OF ORGANISED PARTIES. (7) AUTHORITY: THE CONVEYANCE : CHARTER TYPE SERVICE NATIONAL ROUTE CODE: BOAED CODE . BOAED CODE DESTINATION: TO POINTS WITH A COMMON DESTINATION WITHIN THE BONDARIES OF THE REPUBLIC OF SOUTH AFRICA AND BACK TO POINTS WITHIN THE PROVINCE OF GAUTENG. GAUTENG. ORIGIN : FROM POINTS SITUATED WITHIN THE PROVINCE OF GAUTENG. DESCRIPTION :TRIPS MUST BE BETWEEN POINTS SITUATED WITHIN THE PROVINCE GAUTENG TO POINTS WITH A COMMON DESTINATION WITHIN THE BOUNDARIES OF OF THE REPUBLIC OF SOUTH AFRICA AND TRANSPORTIN THE SAME GROUP BACK TO THE STARTING POINTS WITHIN THE PROVINCEOF GAUTENG. TIME TABLES:PRE-ARRANGED TRIPS . SERVICE CONDITIONS IMPOSED BY THE BOARD: 1 THIS OPERATING LICENCE IS SUBJECT TO ALL THE PELEVANT PROVISIONS OF THE OF TIME TABLES: PRE-ARRANGED TRIPS . SERVICE CONDITIONS IMPOSED BY THE BOARD: 1.THIS OPERATING LICENCE IS SUBJECT TO ALL THE RELEVANT PROVISIONS OF THE GAUTENG PUBLIC PASSENGER ROAD TRANSPORT ACT 7 OF 2001, THE GAUTENG PUBLIC PASSENGER ROAD TRANSPORT REGULATIONS OF 2002, THE NATIONAL LAND TRANSPORT TRANSITION ACT 22 OF 2000, NATIONAL ROAD TRAFFIC ACT 93 OF 1996, REGULATIONS IN TERMS OF NATIONAL ROAD TRAFFIC ACT, 1996 AND ALL THE RELEVANT LOCAL AUTHORIES BY-LAWS WITHIN THE APPLICANTS AREA OF OPERATION. 2.A VALID CERTIFICATE OF FITNESS (COF) MUST BE SUBMITTED TO THE BOARD ON AN ANNUAL BASIS, THAT IS, ONE YEAR FROM THE DATE OF ISSUE. 3.THE VEHICLE THAT WAS APPROVED FOR THE OPERATIONS SHALL NOT BE ALTERED WITHOUT THE BOARGS APPROVAL. 4.THE PERMIT HOLDER SHALL HAVE PUBLIC PASSENGER LIABILITY INSURANCE TO THE VALUE DETERMINED BY THE BOARD, WHICH SHALL BE VALID FOR THE DUIRATION OF THE OPERATING LICENCE. VALUE DETERMINED BY THE BOARD, WHICH SHALL BE VALUE FOR THE DUTRATION OF THE OPERATING LICENCE. 5.THE PUBLIC PASSENGER LIABILITY INSURANCE SHALL BE AVAILBLE IN THE VEHICLE FOR INSPECTION AT ALL TIMES. 6.THE DISTINGUISHING MARK ISSUED WITH THE OPERATING LICENCE MUST BE DISPLAYED ON THE VEHICLE AT ALL TIMES IN THE MANNER PRESCRIBED. 7.THE DRIVER OF THE VEHICLE MUST BE IN POSSESSION OF A VALID PROFESSIONAL DEDUTION DEPMIT (DPDD) DRIVING PERMIT (PRDP).

8. THIS SERVICE IS FOR THE CONVEYANCE OF GROUPS OF PASSEBGERS ON PRE-ARRANGE TRIPS INCLUDING SPECIAL EVENTS WITH A CHAUFFER DRIVEN VEHICLE. 9.A "SPECIAL EVENT" MEANS A CULTURAL MARRIAGE, FUNERALS, RELIGIOUS, SPORTING (SUPPORTERS OR PARTICIPANTS), RECREATIONAL EVENT, OR ANY ENTERTAINTMENT, CONFERENCE.EXHIBITION OR SHOW, WHICH IS TO OCCUR OR BE HELD ON A SPECIFIC DAY OR A NUMBER OF SPECIFIC CONSECUTIVE DAYS AT A PREDETERMINED VENUE OR VENUES. 10. THE VEHICLE MUST BE MARKED IN THE PRESCRIBED MANNER. 11. IN THE CASE OF LONG DISTANCE SERVICE THE HOLDER MUST KEEP IN THE VEHICLE A COMPLETE PASSENGER LIST AS PRESCIBEB, NAMELY NAME OF PASSENGER, CONTACT PERSON, CONTACT NUMBER AND ADRRESS. 12. THE AUTHORITY AND CONDITIONS CONTAINED HEREIN MAY BE REVIEWED AT ANY TIME. TIME. NOTE: THESE CONDITIONS MUST BE DISPLAYED WITHIN THE VEHICLE AT ALL TIMES. OP.8388152. (2) ASTRO TRIP ID NO 201104824723. (3) DISTRICT: JOHANNESBURG. POSTAL ADDRESS: 11 MARGARET STREET, KEMPTON PARK, KEMPTON PARK, 1619. (4) NEW APPLICATION. (5) 1 X 18 PASSENGERS. (6) THE CONVEYANCE OF ORGANISED PARTIES. (7) AUTHORITY: THE CONVEYANCE: TOURISTS SERVICE THE CONVEYANCE: TOU NATIONAL ROUTE CODE : BOARD CODE: DESTINATION : TO ALL TOURRIST ATTRACTIONS WITHIN THE REPUBLIC OF SOUTH AFRICA. AFRICA. ORIGIN: FROM POINTS WITHIN GAUTENG. DESCRIPTION : TOURIST AND THEIR PERSONAL EFFECTS FROM POINTS WITHIN GAUTENG TO TOURIST ATTRACTIONS WITHIN THE REPUBLIC OF SOUTH AFRICA AND RETURN. TIME TABLES : ON PRE-ARRANGED TRIPS. SERVICE CONDITIONS IMPOSED BY THE BOARD : 1. THIS OPERATING LICENCE IS SUBJECT TO ALL THE RELEVANT PROVISIONS OF THE GAUTENG PUBLIC PASSENGER ROAD TRANSPORT ACT 7 OF 2001, THE GAUTENG PUBLIC PASSENGER ROAD TRANSPORT REGULATIONS OF 2002, THE NATIONNAL LAND TRANSPORT TRANSITION ACT ACT 22 OF 2000, ROAD TRAFFIC ACT 93 OF 1996, REGULATION IN TERMS OF NATIONAL ROAD TRAFFIC ACT, 1996AND ALL THE RELEVANT LOCAL AUTHORITIES BY LAWS WITHIN APPLICANTS AREA OF OPERATION. 2.A VALID CERTIFICATE OF FITNESS (COF) MUST BE SUMBMITTED TO THE BOARD ON AN ANNUAL BASIS, ONE YEAR FROM THE DATE OF ISSUE. 3. THE PERMIT HOLDER SHALL HAVE PUBLIC PASSENGER INSURANCE TO THE VALUE DERTEMINED BY THE BOARD, WHICH SHALL BE VALID FOR THE DURATION OF THE OPERATING LICENCE. OPERATING LICENCE 4. THE PUBLIC PASSENGER LIABILITY INSURACE SHALL BE AVAILABLE IN THE VEHICLE FOR INSPECTION AT ALL TIMES. 5.THE DISTIGUISHING MARK ISSUED WITH THE OPERATING LICENCE MUST BE 5.THE DISTIGUISHING MARK ISSUED WITH THE OPERATING LICENCE MUST BE DISPLAYED ON THE VEHICLE AT ALL TIMES IN THE MANNER PRESCRIBED. 6. THE DRIVER OF THE VEHICLE MUST BE IN POSSESSION OF A VALID PROFFESSIONAL DRIVING PERMIT (PRDP) 7.NO DAILY SCHEDULED SERVICES OPERATION IN ACCORDANCE WITH A WILL BE UNDERTATEN BY THE HOLDER OF THIS OPERATING LICENCE IN TERMS OF THIS AUTHORITY FROM ANY POINT REFERRED TO IN THE SAID AUTHORITY TO ANY OTHER POINT REFERRED TO HEREIN. 8.THE SAME TOURIST SHALL EMBARK AND DISEMBARK AT THE SAME POINT OF EMBARKING NOT WITHSTANDING THAT THE POINT OF EMBARKING MAY DIFFER FROM THE THE POINT REFERRED TO HEREIN. 9.THE TOURIST TRAVEL AS A GROUP AND THE TOURISTS COMPRISING SUCH A GROU SHALL EMBARK AND DISEMBARK AS A GROUP AT THE SAME POINT OF EMBARKING NO WITHSTANDING THAT THE POINT OF EMBARKING MAY DIFFER FROM THE THE POINT REFERRED TO HEREIN. DIFFER FROM SUCH A GROUP NOT DISEMBARKING . WHEN TOURIST ARE CONVEYED THE DRIVER OF THE VEHICLE TO WHICH THIS OPERATING LICENCE RELATES OR ANY OTHER PERSON ACCOMPANYING THE TOURIST, FURNISHES SUCH TOURISTS WITH INFORMATION OR COMMENTS WITH REGARD TO ANY MATTER, SUCH A DRIVER OR ANY OTHER PERSON MUST BE REGISTERED AS A TOURIST GUIDE FOR THE RELEVANT GEOGRAPHICAL AREA IN WHICH THE CONVEYANCE TAKES PLACE OR BE REGISTERED AS A SPECIALIST TOUR GUIDE (SECTION 21 OF THE TOURISM ACT) TOUR GUIDE APPROPRIATE TO THAT AREA OR RELEVANT MATTER. 10.IN THE CASE OF A VEHICLE TRANSPORTING LESS THAN NINE PASSENGERS THE DRIVER CAN ALSO ACT AS THE TOUR GUIDE PROVIDED THAT HE/SHE IS QUALIFIED TO DO SO. 11.THE VEHICLE THAT WAS APPROVED FOR THE OPERATIONS SHALL NOT BE ALTERED WITHOUT THE BOARDS APPROVAL . 12.THE AUTHORITY AND CONDITIONS CONTAINED HEREIN MAY BE REVEIWED AT ANY TIME. NOTE THESE CONDITIONS MUST BE DISPLAYED WITHIN THE VEHICLE AT ALL TIMES DISEMBARKING NOTE THESE CONDITIONS MUST ΒE DISPLAYED WITHIN THE VEHICLE AT ALL TIMES THE CONVEYANCE : CHARTER TYPE SERVICE NATIONAL ROUTE CODE BOARD CODE: DESTINATION : TO POINTS WITH A COMMON DESTINATION WITHIN THE BONDARIES OF THE REPUBLIC OF SOUTH AFRICA AND BACK TO POINTS WITHIN THE PROVINCE OF GAUTENG.

ORIGN: FROM POINTS SITUATED WITHIN THE PROVINCE OF GAUTENG . DESCRIPTION :TRIPS MUST BE BETWEEN POINTS SITUATED WITHIN THE PROVINCE GAUTENG TO POINTS WITH A COMMON DESTINATION WITHIN THE BOUNDARIES OF THJE REPUBLIC OF SOUTH AFRICA AND TRANSPORTING THE SAME GROUP BACK TO THE STARTING POINTS WITHIN THE PROVINCE OF GAUTENG. STARTING POINTS WITHIN THE PROVINCE OF GAUTENG. TIME TABLES :PRE-ARRANGED TRIPS. SERVICE CONDITIONS IMPOSED BY THE BOARD: 1.THIS OPERATING LICENCE IS SUBJECT TO ALL THE RELEVANT PROVISIONS OF THE GAUTENG PUBLIC PASSENGER ROAD TRANSPORT ACT 7 OF 2001, THE GAUTENG PUBLIC PASSENGERROAD TRANSPORT REGULATIONS OF 2002, THE NATIONAL LAND TRANSPORT TRANSITION ACT 22 OF 2000, NATIONAL ROAD TRAFFIC ACT 93 OF 1996, REGULATIONS IN TERMS OF NATIONAL ROAD TRAFFIC ACT ,1996 AND ALL THE RELEVENT LOCAL; AUTHORIES BY-LAWS WITHIN THE APPLICANTS AREA OF OPERATION. 2.A VALID CERTIFICATE OF FITNESS (COF)MUST BE SUBMITTED TO THE BOARD ON AN ANNUAL BASIS, THAT IS, ONE YEAR FROM THE DATE OF ISSUE. 3.THE VEHICLE THAT WAS APPROVED FOR THE OPERATIONS SHALL NOT BE ALTERED WITHOUT THE BOARDS APPROVAL. 4.THE PERMIT HOLDER SHALL HAVE PUBLIC PASSENGER LIABILITY INSURANCE TO THE VALUE DETERMINED BY THE BOARD, WHICH SHALL BE VALID FOR THE DURATION OF THE OPERATING LICENCE. VALUE DETERMINED BY THE BOARD, WHICH SHALL BE VALID FOR THE DURATION OF THE OPERATING LICENCE. 5.THE PUBLIC PASSENGER LIABILITY INSURANCE SHALL BE AVAILABLE IN THE VEHICLE GFOR INSPECTION AT ALL TIMES . 6.THE DISTINGUISHING MARK ISSUED WITH THE OPERATING LICENCE MUST BE DISPLAYED ON THE VEHICLE AT ALL TIMES IN THE MANNER PRESCRIBED 7.THE DRIVER OF THE VEHICLE MUST BE IN POSSESSION AF A VALID PROFESSIONAL DRIVING PERMIT (PRDP) 8.THIS SERVICE IS FOR THE CONVEYANCE OF GROUPS OF PASSENGERS ON PRE-ARRANGE TRIPS INCLUDING SPECIAL EVENTS WITH A CHAUFFER DRIVENVEHICLE. 9.A SPECIAL EVENT" MEANS A CULTURAL ,MARRIAGE,FUNERALS,SPORTING(SUPPORTERS OR (SUPPORTERS OR PARTICIPANTS),RECREATIONAL EVENTS, OR ANY ENTERTAINTMENT, CONFERENCE,EXHIBITION OR SHOW, WHICH IS TO OCCUR OR BE HELD ON A SPECIFICDAY OR A NUMBER OF SPECIFIC CONECUTIVE DAYS AT A PREDETERMINED VENUE OR VENUES 10.THE VEHICLE MUST BE MARKED IN THE PRESCRIBED MANNER. 11.IN THE CASE OF LONG DISTANCE SERVICE THE HOLDER MUST KEEP IN THE VEHICLE A COMPLETE PASSENGER LIST AS PRESCRIBED, NAMELY NAME OF PASSENGER, CONTACT PERSON, CONTACT NUMBER AND ADRESS. 12.THE AUTHORITY AND CONDITIONS CONTAINED HEREIN MAY BE REVIEWED AT ANY TIME NOTE : THESE CONDITIONS MUST BE DISPLAYED WITHIN THE VEHICLE AT ALL TIMES. OP.8388159. (2) SIBANYONI MN ID NO 7412165532086. (3) DISTRICT: JOHANNESBURG. POSTAL ADDRESS: PLOT 240, RIVER PARK, VEREENIGING, 1929 (4) NEW APPLICATION. (5) 1 X 7 PASSENGERS. (6) THE CONVEYANCE OF TAXI 1929. PASSENGERS. (7) AUTHORITY: THE CONVEYANCE OF A METERED TAXI SERVICE: NATIONAL ROUTE CODE: BOARD ROUTE CODE: 8926277 DESTINATION: TO ANY WHERE IN THE REPUBLIC OF SOUTH AFRICA. ORIGIN : THE OPERATOR IS ALLOWED TO PICK UP FROM LESLEY STREET TAXI RANK IN VEREENIGING SEDIBENG METRO VEREENIGING SEDIBENG METRO IN GAUTENG PROVINCE AS THE RANKING/PARKING/HOLDING FACILITY. DESCRIPTION: MAY STAND FOR HIRE AT A RANK AS DEFINED ABOVE AND IS AVAILABLE FOR HIRE BY HAILING BY TELEPHONE OR OTHER COMMUNICATION IN SEDIBENG AREA TIME-TABLES: NOT APPLICABLE. SERVICE CONDITIONS IMPOSED BY THE STATE FOR HIRE BY HALLING BY TELEPHONE OR OTHER COMMUNICATION IN SEDIBENG AREA TIME-TABLES: NOT APPLICABLE. SERVICE CONDITIONS IMPOSED BY THE BOARD: 1. THIS OPERATING LICENSE IS SUBJECT TO ALL PROVISIONS OF THE GAUTENG PUBLIC PASSENGER ROAD TRANSPORT ACT 7 OF 2001, GAUTENG PUBLIC PASSENGER ROAD TRANSPORT REGULATIONS OF 2002, THE NATIONAL LAND TRANSPORT TRANSITION ACT22 OF 2000, NATIONAL ROAD TRAFFIC ACT93 OF 1996, REGULATIONS IN TERMS OF NATIONAL ROAD TRAFFIC ACT 1995, ALL BY-LAWS RELEVANT TO THE LOCAL AUTHORITIES WHERE THE OPERATOR OPERATES. 2. A VALID CERTIFICATE OF FITNESS (COF) MUST BE SUBMITTED TO THE BOARD. SUCH A CERTIFICATE SHALL BE RE-EVALUATED ANNUALLY. 3. THE PERMIT HOLDER SHALL HAVE PUBLIC PASSENGER LIABILITY INSURANCE IN SUCH AMOUNTS AS DETERMINED BY THE BOARD, WHICH SHALL BE VALID FOR THE DURATION OF THE PERIOD OF THE OPERATING LICENCE AND WHICH SHALL BE AVAILABLE IN THE VEHICLE FOR INSPECTION AT ALL TIMES. 4. THE DISTINGUISHING MARK ISSUED WITH THE OPERATING LICENCE MUST BE DISPLAYED ON THE VEHICLE AT ALL TIMES IN THE MANNER PRESCRIBED. 5. THE DRIVER OF THE VEHICLE MUST BE IN POSSESSION OF A VALID PROFESSIONAL DRIVING PERMIT (PRDP). 6. THE OPERATOR ALLOWED TO OPERATE A PUBLIC TRANSPORT SERVICE BY MEANS OF A MOTOR VEHICLE IS DESIGNED, OR LAWFULLY ADAPTED,IN COMPLIANCE WITH THE NATIONAL ROAD TRAFFIC ACT, (ACT93 OF 1996), TO CARRY FEWER THAN (05) SEATED PERSONS, INCLUDING THE DRIVER, WHERE THAT VEHICLE: (A) IS AVAILABLE FOR HIRE BY HAILING, BY TELEPHONE OR OTHERWISE;

(B) MAY STAND FOR HIRE AT A RANK AS DEFINED ABOVE; AND
(C) IS EQUIPPED WITH A SEALED METER CALIBRATED TO THE SPECIFIC VEHICLE IN USE, IN GOOD WORKING ORDER, FOR THE PURPOSE OF DETERMINING THE FARE PAYABLE
7. METERED TAXIS MAY LEAVE THEIR DEFINED AREAS OF OPERATING IF:

THEY CARRY THE SAME PASSENGERS TO AND FROM THEIR DESTINATIONS OF OR IF
THE TAXI RETURNS EMPTY.

8. THE VEHICLE MUST BE MARKED IN THE PRESCRIBED MANNER.
9. THE VEHICLE THAT WAS APPROVED FOR THE OPERATIONS MAY NOT BE ALTERED WITHOUT BOARD'S APPROVAL. 10. A METERED TAXI MAY BE OPERATED AT A FARE DETEREMINED BY THE METER IF THE FARE FOR THE PARTICULAR JOURNEY IS AGREED BEFORE THE JOURNEY BEGINS. 11. THE AUTHORITIES AND CONDITIONS CONTAINED HEREIN MAY BE REVIEWED AT ANY TIME. THESE CONDITIONS MUST BE DISPLAYED WITHIN THE VEHICLE NOTE: OP.8388175. (2) MICATO SAFARIS (SA) ID NO 199102003723. (3) JOHANNESBURG. POSTAL ADDRESS: 38 CONSIFA ROAD, WYNBERG, WYNBERG, (4) NEW APPLICATION. (5) 1 X 9 PASSENGERS. (6) THE CONVEYANCE OF TOURISTS. (7) AUTHORITY: THE CONVEYANCE: TOURISTS SERVICE NATIONAL ROUTE CODE : BOAPD CODE. (3) DISTRICT: WYNBÈRG, 7800. BOARD CODE: DESTINATION : TO ALL TOURRIST ATTRACTIONS WITHIN THE REPUBLIC OF SOUTH AFRICA. ORIGIN: FROM POINTS WITHIN GAUTENG. DESCRIPTION : TOURIST AND THEIR PERSONAL EFFECTS FROM POINTS WITHIN GAUTENG TO TOURIST ATTRACTIONS WITHIN THE REPUBLIC OF SOUTH AFRICA AND RETURN. TIME TABLES : ON PRE-ARRANGED TRIPS. SERVICE CONDITIONS IMPOSED BY THE BOARD : 1. THIS OPERATING LICENCE IS SUBJECT TO ALL THE RELEVANT PROVISIONS OF THE GAUTENG PUBLIC PASSENGER ROAD TRANSPORT ACT 7 OF 2001, THE GAUTENG PUBLIC PASSENGER ROAD TRANSPORT REGULATIONS OF 2002, THE NATIONNAL LAND TRANSPORT TRANSITION ACT ACT 22 OF 2000, ROAD TRAFFIC ACT 93 OF 1996, REGULATION IN TERMS OF NATIONAL ROAD TRAFFIC ACT, 1996AND ALL THE RELEVANT LOCAL AUTHORITIES BY LAWS WITHIN APPLICANTS AREA OF OPERATION. 2.A VALID CERTIFICATE OF FITNESS (COF) MUST BE SUMBMITTED TO THE BOARD ON AN ANNUAL BASIS, ONE YEAR FROM THE DATE OF ISSUE. 3. THE PERMIT HOLDER SHALL HAVE PUBLIC PASSENGER INSURANCE TO THE VALUE DERTEMINED BY THE BOARD, WHICH SHALL BE VALID FOR THE DURATION OF THE OPERATING LICENCE. AFRICA. OPERATING DITINE DITINE DIALE DE VALLE FOR THE DORATION OF THE 4. THE PUBLIC PASSENGER LIABILITY INSURACE SHALL BE AVAILABLE IN THE VEHICLE FOR INSPECTION AT ALL TIMES. 5. THE DISTIGUISHING MARK ISSUED WITH THE OPERATING LICENCE MUST BE DISPLAYED ON THE VEHICLE AT ALL TIMES IN THE MANNER PRESCRIBED. 6. THE DRIVER OF THE VEHICLE MUST BE IN POSSESSION OF A VALID PROFFESSIONAL DRIVING PERMIT (PRDP) 7.NO DAILY SCHEDULED SERVICES OPERATION IN ACCORDANCE WITH A WILL BE UNDERTATEN BY THE HOLDER OF THIS OPERATING LICENCE IN TERMS OF THIS AUTHORITY FROM ANY POINT REFERRED TO IN THE SAID AUTHORITY TO ANY OTHER POINT REFERRED TO HEREIN. 8. THE SAME TOURIST SHALL EMBARK AND DISEMBARK AT THE SAME POINT OF EMBARKING NOT WITHSTANDING THAT THE POINT OF EMBARKING MAY DIFFER FROM THE THE POINT REFERRED TO HEREIN. 9. THE TOURIST TRAVEL AS A GROUP AND THE TOURISTS COMPRISING SUCH A GROUP SHALL EMBARK AND DISEMBARK AS A GROUP AT THE SAME POINT OF EMBARKING NOT WITHSTANDING THAT THE POINT OF EMBARKING MAY DIFFER FROM THE POINT OF EMBARKING NOT WITHSTANDING THAT THE POINT OF EMBARKING MAY DIFFER FROM THE POINT OF DISEMBARKING . OPERATING LICENCE GROUP NOT DISEMBARKING DISEMBARKING . WHEN TOURIST ARE CONVEYED THE DRIVER OF THE VEHICLE TO WHICH THIS OPERATING LICENCE RELATES OR ANY OTHER PERSON ACCOMPANYING THE TOURIST, FURNISHES SUCH TOURISTS WITH INFORMATION OR COMMENTS WITH REGARD TO ANY MATTER, SUCH A DRIVER OR ANY OTHER PERSON MUST BE REGISTERED AS A TOURIST GUIDE FOR THE RELEVANT GEOGRAPHICAL AREA IN WHICH THE CONVEYANCE TAKES PLACE OR BE REGISTERED AS A SPECIALIST TOUR GUIDE (SECTION 21 OF THE TOURISM ACT) TOUR GUIDE APPROPRIATE TO THAT AREA OR RELEVANT MATTER. 10.IN THE CASE OF A VEHICLE TRANSPORTING LESS THAN NINE PASSENGERS THE DRIVER CAN ALSO ACT AS THE TOUR GUIDE PROVIDED THAT HE/SHE IS OUDALIETED TO DO SO DRIVER CAN ALSO QUALIFIED TO DO SO. 11. THE VEHICLE THAT WAS APPROVED FOR THE OPERATIONS SHALL NOT BE ALTERED WITHOUT THE BOARDS APPROVAL . 12. THE AUTHORITY AND CONDITIONS CONTAINED HEREIN MAY BE REVEIWED AT TIME. ANY NOTE THESE CONDITIONS MUST DISPLAYED WITHIN THE VEHICLE AT ALL TIMES BE THE CONVEYANCE : CHARTER TYPE SERVICE NATIONAL ROUTE CODE BOARD CODE: DESTINATION :TO POINTS WITH A COMMON DESTINATION WITHIN THE BONDARIES OF THE REPUBLIC OF SOUTH AFRICA AND BACK TO POINTS WITHIN THE PROVINCE OF GAUTENG.

ORIGN: FROM POINTS SITUATED WITHIN THE PROVINCE OF GAUTENG . DESCRIPTION :TRIPS MUST BE BETWEEN POINTS SITUATED WITHIN THE PROVINCE GAUTENG TO POINTS WITH A COMMON DESTINATION WITHIN THE BOUNDARIES OF THJE REPUBLIC OF SOUTH AFRICA AND TRANSPORTING THE SAME GROUP BACK TO THE STARTING POINTS WITHIN THE PROVINCE OF GAUTENG. TIME TABLES :PRE-ARRANGED TRIPS. SERVICE CONDITIONS IMPOSED BY THE BOARD: 1.THIS OPERATING LICENCE IS SUBJECT TO ALL THE RELEVANT PROVISIONS OF THE GAUTENG PUBLIC PASSENGER ROAD TRANSPORT ACT 7 OF 2001, THE GAUTENG PUBLIC PASSENGERROAD TRANSPORT REGULATIONS OF 2002, THE NATIONAL LAND TRANSPORT TRANSITION ACT 22 OF 2000, NATIONAL ROAD TRAFFIC ACT 93 OF 1996, REGULATIONS IN TERMS OF NATIONAL ROAD TRAFFIC ACT , 1996 AND ALL THE RELEVENT LOCAL; AUTHORIES BY-LAWS WITHIN THE APPLICANTS AREA OF OPERATION. 2.A VALID CERTIFICATE OF FITNESS (COF)MUST BE SUBMITTED TO THE BOARD ON AN ANNUAL BASIS, THAT IS, ONE YEAR FROM THE DATE OF ISSUE. 3.THE VEHICLE THAT WAS APPROVED FOR THE OPERATIONS SHALL NOT BE ALTERED WITHOUT THE BOARDS APPROVAL. 4.THE PERMIT HOLDER SHALL HAVE PUBLIC PASSENGER LIABILITY INSURANCE TO THE 4. THE PERMIT HOLDER SHALL HAVE PUBLIC PASSENGER LIABILITY INSURANCE TO THE VALUE DETERMINED BY THE BOARD, WHICH SHALL BE VALID FOR THE DURATION OF THE OPERATING LICENCE. 5.THE PUBLIC PASSENGER LIABILITY INSURANCE SHALL BE VALID FOR THE DURATION OF TH. VEHICLE GFOR INSPECTION AT ALL TIMES . 6.THE DISTINGUISHING MARK ISSUED WITH THE OPERATING LICENCE MUST BE DISPLAYED ON THE VEHICLE AT ALL TIMES IN THE MANNER PRESCRIBED 7.THE DRIVER OF THE VEHICLE MUST BE IN POSSESSION AF A VALID PROFESSIONAL 9.4 THE DRIVER OF THE VEHICLE MUST BE IN POSSESSION AF A VALID PROFESSIONAL DRIVING PERMIT (PRDP) 8.THIS SERVICE IS FOR THE CONVEYANCE OF GROUPS OF PASSENGERS ON PRE-ARRANGE TRIPS INCLUDING SPECIAL EVENTS WITH A CHAUFFER DRIVENVEHICLE. 9.A " 9.A SPECIAL EVENT" MEANS A CULTURAL ,MARRIAGE,FUNERALS,SPORTING(SUPPORTERS OR (SUPPORTERS OR PARTICIPANTS),RECREATIONAL EVENTS, OR ANY ENTERTAINTMENT, CONFERENCE,EXHIBITION OR SHOW, WHICH IS TO OCCUR OR BE HELD ON A SPECIFICDAY OR A NUMBER OF SPECIFIC CONECUTIVE DAYS AT A PREDETERMINED VENUE OR VENUES. VENCE OR VENCES. 10.THE VEHICLE MUST BE MARKED IN THE PRESCRIBED MANNER. 11.IN THE CASE OF LONG DISTANCE SERVICE THE HOLDER MUST KEEP IN THE VEHICLE A COMPLETE PASSENGER LIST AS PRESCRIBED, NAMELY NAME OF PASSENGER, CONTACT PERSON, CONTACT NUMBER AND ADRESS. 12.THE AUTHORITY AND CONDITIONS CONTAINED HEREIN MAY BE REVIEWED AT ANY TIME NOTE : THESE CONDITIONS MUST BE DISPLAYED WITHIN THE VEHICLE AT ALL TIMES. OP.8388176. (2) COPPER SUNSET TOURS AND TRANSFERS ID NO 200603593907. (3) DISTRICT: JOHANNESBURG. POSTAL ADDRESS: 1 FLOOR, SUITE 1 NO.2 HOOD AVENUE, ROSEBANK, 2146. (4) NEW APPLICATION. (5) 9 X 5 PASSENGERS. (6) THE CONVEYANCE OF OTHER. (7) AUTHORITY: THE CONVEYANCE: TOURISTS SERVICE NATIONAL ROUTE CODE : BOARD CODE: DESTINATION : TO ALL TOURRIST ATTRACTIONS WITHIN THE REPUBLIC OF SOUTH AFRICA. ORIGIN: FROM POINTS WITHIN GAUTENG. DESCRIPTION : TOURIST AND THEIR PERSONAL EFFECTS FROM POINTS WITHIN GAUTENG TO TOURIST ATTRACTIONS WITHIN THE REPUBLIC OF SOUTH AFRICA AND RETURN. TIME TABLES : ON PRE-ARRANGED TRIPS. SERVICE CONDITIONS IMPOSED BY THE BOARD : 1. THIS OPERATING LICENCE IS SUBJECT TO ALL THE RELEVANT PROVISIONS OF THE GAUTENG PUBLIC PASSENGER ROAD TRANSPORT ACT 7 OF 2001, THE GAUTENG PUBLIC PASSENGER ROAD TRANSPORT REGULATIONS OF 2002, THE NATIONNAL LAND TRANSPORT TRANSITION ACT ACT 22 OF 2000, ROAD TRAFFIC ACT 93 OF 1996, REGULATION IN TERMS OF NATIONAL ROAD TRAFFIC ACT, 1996AND ALL THE RELEVANT LOCAL AUTHORITIES BY LAWS WITHIN APPLICANTS AREA OF OPERATION. 2.A VALID CERTIFICATE OF FITNESS (COF) MUST BE SUMBMITTED TO THE BOARD ON AN ANNUAL BASIS, ONE YEAR FROM THE DATE OF ISSUE. 3. THE PERMIT HOLDER SHALL HAVE PUBLIC PASSENGER INSURANCE TO THE VALUE DERTEMINED BY THE BOARD, WHICH SHALL BE VALID FOR THE DURATION OF THE OPERATING LICENCE. AFRICA. OPERATING LICENCE OPERATING LICENCE. 4. THE PUBLIC PASSENGER LIABILITY INSURACE SHALL BE AVAILABLE IN THE VEHICLE FOR INSPECTION AT ALL TIMES. 5. THE DISTIGUISHING MARK ISSUED WITH THE OPERATING LICENCE MUST BE DISPLAYED ON THE VEHICLE AT ALL TIMES IN THE MANNER PRESCRIBED. 6. THE DRIVER OF THE VEHICLE MUST BE IN POSSESSION OF A VALID PROFFESSIONAL DRIVING PERMIT (PRDP) 7.NO DAILY SCHEDULED SERVICES OPERATION IN ACCORDANCE WITH A WILL BE UNDERTATEN BY THE HOLDER OF THIS OPERATING LICENCE IN TERMS OF THIS AUTHORITY FROM ANY POINT REFERRED TO IN THE SAID AUTHORITY TO ANY OTHER POINT REFERRED TO HEREIN. 8. THE SAME TOURIST SHALL EMBARK AND DISEMBARK AT THE SAME POINT OF

EMBARKING NOT WITHSTANDING THAT THE POINT OF EMBARKING MAY DIFFER FROM EMBARKING NOT WITHSTANDING THAT THE POINT OF EMBARKING MAY DIFFER FROM THE THE POINT REFERRED TO HEREIN. 9.THE TOURIST TRAVEL AS A GROUP AND THE TOURISTS COMPRISING SUCH A GROUP SHALL EMBARK AND DISEMBARK AS A GROUP AT THE SAME POINT OF EMBARKING NOT WITHSTANDING THAT THE POINT OF EMBARKING MAY DIFFER FROM THE POINT OF WITH TANDING THAT THE FOINT OF EMBARKING MAY DIFFER FROM THE FOINT OF DISEMBARKING. WHEN TOURIST ARE CONVEYED THE DRIVER OF THE VEHICLE TO WHICH THIS OPERATING LICENCE RELATES OR ANY OTHER PERSON ACCOMPANYING THE TOURIST, FURNISHES SUCH TOURISTS WITH INFORMATION OR COMMENTS WITH REGARD TO ANY MATTER, SUCH A DRIVER OR ANY OTHER PERSON MUST BE REGISTERED AS A TOURIST GUIDE FOR THE RELEVANT GEOGRAPHICAL AREA IN WHICH THE CONVEYANCE TAKES PLACE OR BE REGISTERED AS A SPECIALIST TOUR GUIDE (SECTION 21 OF THE TOURISM ACT) TOUR GUIDE APPROPRIATE TO THAT AREA OR RELEVANT MATTER. 10.IN THE CASE OF A VEHICLE TRANSPORTING LESS THAN NINE PASSENGERS THE DRIVER CAN ALSO ACT AS THE TOUR GUIDE PROVIDED THAT HE/SHE IS QUALIFIED TO DO SO. 11.THE VEHICLE THAT WAS APPROVED FOR THE OPERATIONS SHALL NOT BE ALTERED WITHOUT THE BOARDS APPROVAL . 12.THE AUTHORITY AND CONDITIONS CONTAINED HEREIN MAY BE REVEIWED AT ANY TIME. NOTE THESE CONDITIONS MUST BE DISPLAYED WITHIN THE VEHICLE AT ALL TIMES SHUTTLE SERVICE DISEMBARKING SHUTTLE SERVICE THE CONVEYANCE OF :SHUTTLE SERVICE: NATIONAL ROUTE CODE: BOARD ROUTE CODE: DESTINATION :OR TAMBO INTERNATIONAL AIRPORT ON PRE-ARRANGED TRIPS: ORIGIN:FROM ROSEBANK, JHB CBD, HOUGHTON, PARKVIEW, RANDBURG, FOURWAYS, EASTGATE DESCRIPTION: SHUTTLE SERVICE MEANS A PUBLIC PASSENGR ROAD TRANSPORT SERVICE PROVIDED IN (*): THE FOLLOWING LIMITED AREA PROVIDED IN (*): THE FOLLOWING LIMITED AREA: ON THE FOLLOWING FIXED ROUTES (*DELETE THE ITEM THAT IS NOT RELEVANT) TIME TABLES:THIS IS A SCHEDULED **SERVICE AVAILABLE AT THE FOLLOWING TIMES (**ADD IN RELEVANT TIME TABLE HERE OR UNSSCHEDULED ON DEMAND ,AS REFERRED TO IN SECTION 17 OF THE GPPRTA; SERVICE CONDITIONS IMPOSED BY THE BOARD: .THIS OPERATING LICENCE IS SUBJECT TO ALL THE RELEVANT PROVINCES OF THE GAUTENG PUBLIC PASSENGER ROAD TRANSPORT REGULATIONS OF 2002 ,THE NATIONAL LAND TRANSPORT TRANSITION ACT 22 OF 2000,NATIONAL ROAD TRAFFIC ACT ,1996 AND ALL BY LAWS RELEVENT TO THE LOCAL AITHORITIES WHERE THE OPERATES.18 .A VALID CERTIFICATE OF FITNESS (COF) MUST BE SUBMITTED TO THE BOARD ON AN ANNAUL BASIS ONE YEAR FROM THE DATE OF ISSUE . .THE PERMIT HOLDER SHALL HAVE PUBLIC PASSENGER LIABILITY INSURANCE IN SUCH AMOUNTS AS DETERMINED BY THE BOARD ,WHICH SHALL BE VALID FOR THE DURATION OF THE PERMIT HOLDER SHALL HAVE PUBLIC PASSENGER LIABILITY INSURANCE IN SUCH AMOUNTS AS DETERMINED BY THE BOARD ,WHICH SHALL BE AVAILABLE IN THE VEHICLE FOR INSPECTION AT ALL TIMES . THE DISTINGUISHING MARK ISSUED WITH THE OPERATING LICENCE MUST DISPLAYED ON THE VEHICLE AT ALL TIMES IN THE MANNER PRESCRIBED. .THE DRIVER OF THE VEHICLE MUST IN POSSESSION AF A VALID PROFESSIONAL DRIVING PERMIT (PRDP). . PREDETERMINED TARIFF OF R370 PER ROURE WHICH IS ADVERTISED AT AS -APPROVED BY THE BOARD WILL BE CHARGED. .THE VEHICLE MUST BE MARKED IN THE PRESCRIBED MANNER. .THE VEHICLE MUST BE MARKED IN THE PRESCRIBED MANNER. .THE VEHICLE MARK BE APPROVED FOR THE OPERATIONS MAY NOT BE ALTERED WITHOUT BOARDS APPROVAL .THE VEHICLE THAT WAS APPROVED FOR THE OPERATIONS MAY NOT BE ALTERED WITHOUT BOARDS APPROVAL WITHOUT BOARDS APPROVAL .THE AUTHORITY AND CONDITIONS CONTAINED HEREIN MAY BE REVIEWED AT ANY TIME NOTE: THESE CONDITION MUST BE DISPLAYED WITHIN THE VEHICLE TO OR TAMBO INTERNATIONAL AIRPORT TO FROM PRICE PARKVIEW R105.00 GREENSIDE R105.00 MELILLE R105.00 R105.00 MILLPARK R105.00 PARKHURST R105.00 KILLARNEY R105.00 R105.00 PARKTOWN ROSEBANK AUCKLAND PARK R105.00 BRAAMFONTEIN R105.00 DUNKELD WEST CONSTITUTIONAL HILL CRAIGHALL PARK R105.00 R150.00 R150.00 HOUGHTON R210.00 HYDE PARK MELROSE ARCH R200.00 R210.00 JHB CBD R165.00 SANDTON R210.00 RANDBURG R310.00 GOLD REEF CITY R325.00

No. 35484 105

OR TAMBO INTERNATIONAL AIRPORT EASTGATE R325.00 R420.00 R325.00 BRYANSTON RIVONIA WOODMEAD R460.00 JNM OR TAMBO INTERNATIONAL AIRPORT OR TAMBO INTERNATIONAL AIRPORT OR TAMBO INTERNATIONAL AIRPOERT WOODMEAD R460.00 FOURWAYS R460.00 R460.00 MIDRAND OR TAMBO INTERNATIONAL AIRPOER OR TAMBO INTERNATIONAL AIRPORT ROODEPOORT R560.00 SOWETO R560.00 LANSERIA AIRPORT R675.00 R940.00 PRETORIA SUN CITY R2400.00 ENTABENI/WATERBERG R2800.00 OP.8388177. (2) COPPER SUNSET TOURS AND TRANSFERS ID NO 200603593907. (3) DISTRICT: JOHANNESBURG. POSTAL ADDRESS: 1 FLOOR, SUITE 1 NO.2 HOOD AVENUE, ROSEBANK, 2146. (4) NEW APPLICATION. (5) 9 X 9 PASSENGERS. (6) THE CONVEYANCE OF OTHER. (7) AUTHORITY: THE CONVEYANCE: TOURISTS SERVICE NATIONAL POUTE CODE . NATIONAL ROUTE CODE : BOARD CODE: DESTINATION : TO ALL TOURRIST ATTRACTIONS WITHIN THE REPUBLIC OF SOUTH AFRICA. ORIGIN: FROM POINTS WITHIN GAUTENG. DESCRIPTION : TOURIST AND THEIR PERSONAL EFFECTS FROM POINTS WITHIN GAUTENG TO TOURIST ATTRACTIONS WITHIN THE REPUBLIC OF SOUTH AFRICA AND RETURN. TIME TABLES : ON PRE-ARRANGED TRIPS. SERVICE CONDITIONS IMPOSED BY THE BOARD : 1. THIS OPERATING LICENCE IS SUBJECT TO ALL THE RELEVANT PROVISIONS OF THE GAUTENG PUBLIC PASSENGER ROAD TRANSPORT ACT 7 OF 2001, THE GAUTENG PUBLIC PASSENGER ROAD TRANSPORT REGULATIONS OF 2002, THE NATIONNAL LAND TRANSPORT TRANSITION ACT ACT 22 OF 2000, ROAD TRAFFIC ACT 93 OF 1996, REGULATION IN TERMS OF NATIONAL ROAD TRAFFIC ACT, 1996AND ALL THE RELEVANT LOCAL AUTHORITIES BY LAWS WITHIN APPLICANTS AREA OF OPERATION. 2.A VALID CERTIFICATE OF FITNESS (COF) MUST BE SUMBMITTED TO THE BOARD ON AN ANNUAL BASIS, ONE YEAR FROM THE DATE OF ISSUE. 3. THE PERMIT HOLDER SHALL HAVE PUBLIC PASSENGER INSURANCE TO THE VALUE DERTEMINED BY THE BOARD, WHICH SHALL BE VALID FOR THE DURATION OF THE OPERATING LICENCE. AFRICA. DERIGINED DI TIME DOIT MICH DIGHT DE DE THED TOR THE DISTICT OF THE OPERATING LICENCE. 4. THE PUBLIC PASSENGER LIABILITY INSURACE SHALL BE AVAILABLE IN THE VEHICLE FOR INSPECTION AT ALL TIMES. 5. THE DISTIGUISHING MARK ISSUED WITH THE OPERATING LICENCE MUST BE DISPLAYED ON THE VEHICLE AT ALL TIMES IN THE MANNER PRESCRIBED. 6. THE DRIVER OF THE VEHICLE MUST BE IN POSSESSION OF A VALID PROFFESSIONAL DRIVING PERMIT (PRDP) 7.NO DAILY SCHEDULED SERVICES OPERATION IN ACCORDANCE WITH A WILL BE UNDERTATEN BY THE HOLDER OF THIS OPERATING LICENCE IN TERMS OF THIS AUTHORITY FROM ANY POINT REFERRED TO IN THE SAID AUTHORITY TO ANY OTHER POINT REFERRED TO HEREIN. 8. THE SAME TOURIST SHALL EMBARK AND DISEMBARK AT THE SAME POINT OF EMBARKING NOT WITHSTANDING THAT THE POINT OF EMBARKING MAY DIFFER FROM THE THE POINT REFERRED TO HEREIN. 9. THE TOURIST TRAVEL AS A GROUP AND THE TOURISTS COMPRISING SUCH A GROUP SHALL EMBARK AND DISEMBARK AS A GROUP AT THE SAME POINT OF EMBARKING NOT WITHSTANDING THAT THE POINT OF EMBARKING MAY DIFFER FROM THE THE POINT OF EMBARKING NOT WITHSTANDING THAT THE DOINT OF EMBARKING DISEMBARK AND DISEMBARKING MAY DIFFER FROM THE POINT OF DISEMBARKING . OPERATING LICENCE DISEMBARKING . WHEN TOURIST ARE CONVEYED THE DRIVER OF THE VEHICLE TO WHICH THIS OPERATING LICENCE RELATES OR ANY OTHER PERSON ACCOMPANYING THE TOURIST, FURNISHES SUCH TOURISTS WITH INFORMATION OR COMMENTS WITH REGARD TO ANY MATTER, SUCH A DRIVER OR ANY OTHER PERSON MUST BE REGISTERED AS A TOURIST GUIDE FOR THE RELEVANT GEOGRAPHICAL AREA IN WHICH THE CONVEYANCE TAKES PLACE OR BE REGISTERED AS A SPECIALIST TOUR GUIDE (SECTION 21 OF THE TOURISM ACT) TOUR GUIDE APPROPRIATE TO THAT AREA OR RELEVANT MATTER. 10.IN THE CASE OF A VEHICLE TRANSPORTING LESS THAN NINE PASSENGERS THE DRIVER CAN ALSO ACT AS THE TOUR GUIDE PROVIDED THAT HE/SHE IS QUALIFIED TO DO SO. 11.THE VEHICLE THAT WAS APPROVED FOR THE OPERATIONS SHALL NOT BE DISEMBARKING 11.THE VEHICLE THAT WAS APPROVED FOR THE OPERATIONS SHALL NOT BE ALTERED WITHOUT THE BOARDS APPROVAL . 12.THE AUTHORITY AND CONDITIONS CONTAINED HEREIN MAY BE REVEIWED AT ANY TIME. NOTE THESE CONDITIONS MUST BE DISPLAYED WITHIN THE VEHICLE AT ALL TIMES SHUTTLE SERVICE THE CONVEYANCE OF :SHUTTLE SERVICE: NATIONAL ROUTE CODE: BOARD ROUTE CODE: DESTINATION :OR TAMBO INTERNATIONAL AIRPORT ON PRE-ARRANGED TRIPS: ORIGIN:FROM ROSEBANK, JHB CBD, HOUGHTON, PARKVIEW, RANDBURG, FOURWAYS, EASTGATE

DESCRIPTION: SHUTTLE SERVICE MEANS A PUBLIC PASSENGR ROAD TRANSPORT SERVICE PROVIDED IN (*): THE FOLLOWING LIMITED AREA: THE FOLLOWING LIMITED AREA: ON THE FOLLOWING FIXED ROUTES (*DELETE THE ITEM THAT IS NOT RELEVANT) TIME TABLES:THIS IS A SCHEDULED **SERVICE AVAILABLE AT THE FOLLOWING TIMES (**ADD IN RELEVANT TIME TABLE HERE OR UNSSCHEDULED ON DEMAND, AS REFERRED TO IN SECTION 17 OF THE GPPRTA; SERVICE CONDITIONS IMPOSED BY THE BOARD: .THIS OPERATING LICENCE IS SUBJECT TO ALL THE RELEVANT PROVINCES OF THE GAUTENG PUBLIC PASSENGER ROAD TRANSPORT REGULATIONS OF 2002, THE NATIONAL LAND TRANSPORT TRANSITION ACT 22 OF 2000,NATIONAL ROAD TRAFFIC ACT, 1996 AND ALL BY LAWS RELEVENT TO THE LOCAL AITHORITIES WHERE THE OPERATES.18 A VALID CERTIFICATE OF FITNESS (COF) MUST BE SUBMITTED TO THE BOARD ON AN ANNAUL BASIS ONE YEAR FROM THE DATE OF ISSUE. .THE PERMIT HOLDER SHALL HAVE PUBLIC PASSENGER LIABILITY INSURANCE IN SUCH AMOUNTS AS DETERMINED BY THE BOARD, WHICH SHALL BE VALID FOR THE DURATION OF THE PERIOD OF THE OPERATING LICENCE AND WHICH SHALL BE AVAILABLE IN THE VEHICLE FOR INSPECTION AT ALL TIMES. THE DISTINGUISHING MARK ISSUED WITH THE OPERATING LICENCE MUST DISPLAYED ON THE VEHICLE AT ALL TIMES IN THE MANNER PRESCRIBED. .THE DRIVER OF THE VEHICLE MUST IN POSSESSION AF A VALID PROFESSIONAL DRIVING PERMIT (PRDP). . A PREDETERMINED TARIFF OF R370 PER ROURE WHICH IS ADVERTISED AT AS -ADDOWNED BY THE POADD WILL BE CHARGED DRIVING PERMIT (PRDP). .A PREDETERMINED TARIFF OF R370 PER ROURE WHICH IS ADVERTISED AT AS -APPROVED BY THE BOARD WILL BE CHARGED. .THE VEHICLE MUST BE MARKED IN THE PRESCRIBED MANNER. .THE VEHICLE THAT WAS APPROVED FOR THE OPERATIONS MAY NOT BE ALTERED WITHOUT BOARDS APPROVAL .THE AUTHORITY AND CONDITIONS CONTAINED HEREIN MAY BE REVIEWED AT ANY TIME NOTE:THESE CONDITION MUST BE DISPLAYED WITHIN THE VEHICLE FROM FROM TO PRICE OR TAMBO INTERNATIONAL AIRPORT PARKVIEW R105.00 R105.00 GREENSIDE MELILLE R105.00 MILLPARK R105.00 OR TAMBO INTERNATIONAL AIRPORT PARKHURST R105.00 KILLARNEY R105.00 PARKTOWN R105.00 ROSEBANK R105.00 AUCKLAND PARK R105.00 BRAAMFONTEIN R105.00 DUNKELD WEST CONSTITUTIONAL HILL R105 .00 R150.00 CRAIGHALL PARK R150.00 HOUGHTON R210.00 HYDE PARK MELROSE ARCH R200.00 R210.00 JHB CBD R165.00 SANDTON R210.00 R310.00 RANDBURG GOLD REEF CITY R325.00 EASTGATE R325.00 R420.00 BRYANSTON R325.00 RIVONIA WOODMEAD R460.00 MINT OR TAMBO INTERNATIONAL AIRPORT OR TAMBO INTERNATIONAL AIRPORT OR TAMBO INTERNATIONAL AIRPOERT OR TAMBO INTERNATIONAL AIRPORT WOODMEAD R460.00 FOURWAYS R460.00 MIDRAND R460.00 R560.00 R560.00 ROODEPOORT SOWETO LANSERIA AIRPORT R675.00 PRETORIA SUN CITY R940.00 R2400.00 ENTABENI/WATERBERG R2800.00 OP.8388195. (2) ZONDO XS ID NO 7511225321081. (3) DISTRICT: JOHANNESBURG. POSTAL ADDRESS: 1569 EXT 1, ORANGE FARM, ORANGE FARM, 1830. (4) NEW APPLICATION. (5) 1 X 14 PASSENGERS. (6) THE CONVEYANCE OF ORGANISED PARTIES. (7) AUTHORITY: THE CONVEYANCE : CHARTER TYPE SERVICE NATIONAL ROUTE CODE: BOAED CODE DESTINATION: TO POINTS WITH A COMMON DESTINATION WITHIN THE BONDARIES OF THE REPUBLIC OF SOUTH AFRICA AND BACK TO POINTS WITHIN THE PROVINCE OF

GAUTENG. ORIGIN : FROM POINTS SITUATED WITHIN THE PROVINCE OF GAUTENG. DESCRIPTION :TRIPS MUST BE BETWEEN POINTS SITUATED WITHIN THE PROVINCE

GAUTENG TO POINTS WITH A COMMON DESTINATION WITHIN THE BOUNDARIES OF OF THE REPUBLIC OF SOUTH AFRICA AND TRANSPORTIN THE SAME GROUP BACK TO THE STARTING POINTS WITHIN THE PROVINCEOF GAUTENG. TIME TABLES: PRE-ARRANGED TRIPS . SERVICE CONDITIONS IMPOSED BY THE BOARD: 1.THIS OPERATING LICENCE IS SUBJECT TO ALL THE RELEVANT PROVISIONS OF THE GAUTENG PUBLIC PASSENGER ROAD TRANSPORT ACT 7 OF 2001, THE GAUTENG PUBLIC PASSENGER ROAD TRANSPORT REGULATIONS OF 2002, THE NATIONAL LAND TRANSPORT TRANSITION ACT 22 OF 2000, NATIONAL ROAD TRAFFIC ACT 93 OF 1996, REGULATIONS IN TERMS OF NATIONAL ROAD TRAFFIC ACT, 1996 AND ALL THE RELEVANT LOCAL AUTHORIES BY-LAWS WITHIN THE APPLICANTS AREA OF OPERATION. 2.A VALID CERTIFICATE OF FITNESS (COF) MUST BE SUBMITTED TO THE BOARD ON AN ANNUAL BASIS, THAT IS, ONE YEAR FROM THE DATE OF ISSUE. 3.THE VEHICLE THAT WAS APPROVED FOR THE OPERATIONS SHALL NOT BE ALTERED WITHOUT THE BOARGS APPROVAL. 4.THE PERMIT HOLDER SHALL HAVE PUBLIC PASSENGER LIABILITY INSURANCE TO THE VALUE DETERMINED BY THE BOARD, WHICH SHALL BE VALID FOR THE DUIRATION OF THE OPERATING LICENCE. OPERATING LICENCE 5. THE PUBLIC PASSENGER LIABILITY INSURANCE SHALL BE AVAILBLE IN THE VEHICLE FOR INSPECTION AT ALL TIMES. 6.THE DISTINGUISHING MARK ISSUED WITH THE OPERATING LICENCE MUST BE DISPLAYED ON THE VEHICLE AT ALL TIMES IN THE MANNER PRESCRIBED. 7.THE DRIVER OF THE VEHICLE MUST BE IN POSSESSION OF A VALID PROFESSIONAL 7. THE DRIVER OF THE VEHICLE MUST BE IN POSSESSION OF A VALID PROFESSIONAL DRIVING PERMIT(PRDP). 8. THIS SERVICE IS FOR THE CONVEYANCE OF GROUPS OF PASSEBGERS ON PRE-ARRANGE TRIPS INCLUDING SPECIAL EVENTS WITH A CHAUFFER DRIVEN VEHICLE. 9. A "SPECIAL EVENT" MEANS A CULTURAL.MARRIAGE,FUNERALS,RELIGIOUS,SPORTING (SUPPORTERS OR PARTICIPANTS),RECREATIONAL EVENT, OR ANY ENTERTAINTMENT, CONFERENCE.EXHIBITION OR SHOW,WHICH IS TO OCCUR OR BE HELD ON A SPECIFIC DAY OR A NUMBER OF SPECIFIC CONSECUTIVE DAYS AT A PREDETERMINED VENUE OR VENUES. 10. THE VEHICLE MUST BE MARKED IN THE PRESCRIBED MANNER. 11. IN THE CASE OF LONG DISTANCE SERVICE THE HOLDER MUST KEEP IN THE VEHICLE A COMPLETE PASSENGER LIST AS PRESCIBED,NAMELY NAME OF PASSENGER,CONTACT PERSON,CONTACT NUMBER AND ADRRESS. 12. THE AUTHORITY AND CONDITIONS CONTAINED HEREIN MAY BE REVIEWED AT ANY 12. THE AUTHORITY AND CONDITIONS CONTAINED HEREIN MAY BE REVIEWED AT ANY TIME. NOTE: THESE CONDITIONS MUST BE DISPLAYED WITHIN THE VEHICLE AT ALL TIMES. OP.8388197. (2) SKHOSANA MP ID NO 8703096101085. (3) DISTRICT: JOHANNESBURG. POSTAL ADDRESS: 11 CAYANA STREET, ZAKARIYA PARK, ZAKARIYA PARK, 1813. (4) NEW APPLICATION. (5) 1 X 14 PASSENGERS. (6) THE CONVEYANCE OF ORGANISED PARTIES. (7) AUTHORITY: THE CONVEYANCE : CHARTER TYPE SERVICE NATIONAL ROUTE CODE: BOAED CODE : DESTINATION: TO POINTS WITH A COMMON DESTINATION WITHIN THE BONDARIES O THE REPUBLIC OF SOUTH AFRICA AND BACK TO POINTS WITHIN THE PROVINCE OF BOAED CODE THE BONDARIES OF GAUTENG. GAUTENG. ORIGIN : FROM POINTS SITUATED WITHIN THE PROVINCE OF GAUTENG. DESCRIPTION :TRIPS MUST BE BETWEEN POINTS SITUATED WITHIN THE PROVINCE GAUTENG TO POINTS WITH A COMMON DESTINATION WITHIN THE BOUNDARIES OF OF THE REPUBLIC OF SOUTH AFRICA AND TRANSPORTIN THE SAME GROUP BACK TO THE STARTING POINTS WITHIN THE PROVINCEOF GAUTENG. TIME TABLES:PRE-ARRANGED TRIPS . SERVICE CONDITIONS IMPOSED BY THE BOARD: 1 THIS OPERATING LICENCE IS SUBJECT TO ALL THE PELEVANT PROVISIONS OF THE OF TIME TABLES: PRE-ARRANGED TRIPS . SERVICE CONDITIONS IMPOSED BY THE BOARD: 1.THIS OPERATING LICENCE IS SUBJECT TO ALL THE RELEVANT PROVISIONS OF THE GAUTENG PUBLIC PASSENGER ROAD TRANSPORT ACT 7 OF 2001, THE GAUTENG PUBLIC PASSENGER ROAD TRANSPORT REGULATIONS OF 2002, THE NATIONAL LAND TRANSPORT TRANSITION ACT 22 OF 2000, NATIONAL ROAD TRAFFIC ACT 93 OF 1996, REGULATIONS IN TERMS OF NATIONAL ROAD TRAFFIC ACT, 1996 AND ALL THE RELEVANT LOCAL AUTHORIES BY-LAWS WITHIN THE APPLICANTS AREA OF OPERATION. 2.A VALID CERTIFICATE OF FITNESS (COF) MUST BE SUBMITTED TO THE BOARD ON AN ANNUAL BASIS, THAT IS, ONE YEAR FROM THE DATE OF ISSUE. 3.THE VEHICLE THAT WAS APPROVED FOR THE OPERATIONS SHALL NOT BE ALTERED WITHOUT THE BOARGS APPROVAL. 4.THE PERMIT HOLDER SHALL HAVE PUBLIC PASSENGER LIABILITY INSURANCE TO THE VALUE DETERMINED BY THE BOARD, WHICH SHALL BE VALID FOR THE DUIRATION OF THE OPERATING LICENCE. VALUE DETERMINED BY THE BOARD, WHICH BRAIL DE VALUE FOR THE DETERMINED BY THE BOARD, WHICH BRAIL DE VALUE FOR THE DETERMINED BY THE BOARD, WHICH BRAIL DE VALUE FOR THE VEHICLE IN THE VEHICLE IN THE VEHICLE IN THE VEHICLE IN THE VEHICLE MUST BE DISPLAYED ON THE VEHICLE AT ALL TIMES IN THE MANNER PRESCRIBED. 7. THE DRIVER OF THE VEHICLE AT ALL TIMES IN THE MANNER PRESCRIBED. 7. THE DRIVER OF THE VEHICLE MUST BE IN POSSESSION OF A VALID PROFESSIONAL DRIVING PERMIT(PRDP). 8 THIS SERVICE IS FOR THE CONVEYANCE OF GROUPS OF PASSEBGERS ON 8. THIS SERVICE IS FOR THE CONVEYANCE OF GROUPS OF PASSEBGERS ON PRE-ARRANGE TRIPS INCLUDING SPECIAL EVENTS WITH A CHAUFFER DRIVEN VEHICLE. 9.A "SPECIAL EVENT" MEANS A CULTURAL.MARRIAGE,FUNERALS,RELIGIOUS,SPORTING

(SUPPORTERS OR PARTICIPANTS), RECREATIONAL EVENT, OR ANY ENTERTAINTMENT, CONFERENCE.EXHIBITION OR SHOW, WHICH IS TO OCCUR OR BE HELD ON A SPECIFIC DAY OR A NUMBER OF SPECIFIC CONSECUTIVE DAYS AT A PREDETERMINED VENUE OR VENUES. 10.THE VEHICLE MUST BE MARKED IN THE PRESCRIBED MANNER. 11.IN THE CASE OF LONG DISTANCE SERVICE THE HOLDER MUST KEEP IN THE VEHICLE A COMPLETE PASSENGER LIST AS PRESCIBEB, NAMELY NAME OF PASSENGER, CONTACT PERSON, CONTACT NUMBER AND ADRRESS. 12.THE AUTHORITY AND CONDITIONS CONTAINED HEREIN MAY BE REVIEWED AT ANY TIME. TIME OP.8388237. (2) ZIMBA MW ID NO 7203265327083. (3) DISTRICT: JOHANNESBURG. POSTAL ADDRESS: 20353 UMFISANE LANE, MFUNDO PARK, VOSLOORUS, 1475. (4) NEW APPLICATION. (5) 1 X 14 PASSENGERS. (6) THE CONVEYANCE OF OTHER. (7) AUTHORITY: THE CONVEYANCE: TOURISTS SERVICE NATIONAL ROUTE CODE NOTE: THESE CONDITIONS MUST BE DISPLAYED WITHIN THE VEHICLE AT ALL TIMES. NATIONAL ROUTE CODE : BOARD CODE: DESTINATION : TO ALL TOURRIST ATTRACTIONS WITHIN THE REPUBLIC OF SOUTH AFRICA. ORIGIN: FROM POINTS WITHIN GAUTENG. DESCRIPTION : TOURIST AND THEIR PERSONAL EFFECTS FROM POINTS WITHIN GAUTENG TO TOURIST ATTRACTIONS WITHIN THE REPUBLIC OF SOUTH AFRICA AND RETURN. TIME TABLES : ON PRE-ARRANGED TRIPS. SERVICE CONDITIONS IMPOSED BY THE BOARD : 1. THIS OPERATING LICENCE IS SUBJECT TO ALL THE RELEVANT PROVISIONS OF THE GAUTENG PUBLIC PASSENGER ROAD TRANSPORT ACT 7 OF 2001, THE GAUTENG PUBLIC PASSENGER ROAD TRANSPORT REGULATIONS OF 2002, THE NATIONNAL LAND TRANSPORT TRANSITION ACT ACT 22 OF 2000, ROAD TRAFFIC ACT 93 OF 1996, REGULATION IN TERMS OF NATIONAL ROAD TRAFFIC ACT, 1996AND ALL THE RELEVANT LOCAL AUTHORITIES BY LAWS WITHIN APPLICANTS AREA OF OPERATION. 2.A VALID CERTIFICATE OF FITNESS (COF) MUST BE SUMBMITTED TO THE BOARD ON AN ANNUAL BASIS, ONE YEAR FROM THE DATE OF ISSUE. 3. THE PERMIT HOLDER SHALL HAVE PUBLIC PASSENGER INSURANCE TO THE VALUE DERTEMINED BY THE BOARD, WHICH SHALL BE VALID FOR THE DURATION OF THE OPERATING LICENCE. AFRICA. OPERATING LICENCE THE PUBLIC PASSENGER LIABILITY INSURACE SHALL BE AVAILABLE IN THE 4. 4. THE PUBLIC PASSENGER LIABILITI INSURACE SHALL BE AVAILABLE IN VEHICLE FOR INSPECTION AT ALL TIMES. 5. THE DISTIGUISHING MARK ISSUED WITH THE OPERATING LICENCE MUS DISPLAYED ON THE VEHICLE AT ALL TIMES IN THE MANNER PRESCRIBED. 6. THE DRIVER OF THE VEHICLE MUST BE IN POSSESSION OF A VALID PROFFESSIONAL DRIVING PERMIT (PRDP) MUST BE 6. THE DRIVER OF THE VEHICLE MUST BE IN POSSESSION OF A VALID PROFFESSIONAL DRIVING PERMIT (PRDP) 7.NO DAILY SCHEDULED SERVICES OPERATION IN ACCORDANCE WITH A WILL BE UNDERTATEN BY THE HOLDER OF THIS OPERATING LICENCE IN TERMS OF THIS AUTHORITY FROM ANY POINT REFERRED TO IN THE SAID AUTHORITY TO ANY OTHER POINT REFERRED TO HEREIN. 8. THE SAME TOURIST SHALL EMBARK AND DISEMBARK AT THE SAME POINT OF EMBARKING NOT WITHSTANDING THAT THE POINT OF EMBARKING MAY DIFFER FROM THE THE POINT REFERRED TO HEREIN. 9. THE TOURIST TRAVEL AS A GROUP AND THE TOURISTS COMPRISING SUCH A GROUP SHALL EMBARK AND DISEMBARK AS A GROUP AT THE SAME POINT OF EMBARKING NOT WITHSTANDING THAT THE POINT OF EMBARKING MAY DIFFER FROM THE POINT OF DISEMBARK AND DISEMBARK AS A GROUP AT THE SAME POINT OF EMBARKING NOT WITHSTANDING THAT THE POINT OF EMBARKING MAY DIFFER FROM THE POINT OF DISEMBARKING DISEMBARKING . WHEN TOURIST ARE CONVEYED THE DRIVER OF THE VEHICLE TO WHICH THIS OPERATING LICENCE RELATES OR ANY OTHER PERSON ACCOMPANYING THE TOURIST, FURNISHES SUCH TOURISTS WITH INFORMATION OR COMMENTS WITH REGARD TO ANY MATTER, SUCH A DRIVER OR ANY OTHER PERSON MUST BE REGISTERED AS A TOURIST GUIDE FOR THE RELEVANT GEOGRAPHICAL AREA IN WHICH THE CONVEYANCE TAKES PLACE OR BE REGISTERED AS A SPECIALIST TOUR GUIDE (SECTION 21 OF THE TOURISM ACT) TOUR GUIDE APPROPRIATE TO THAT AREA OR RELEVANT MATTER. 10.IN THE CASE OF A VEHICLE TRANSPORTING LESS THAN NINE PASSENGERS THE DRIVER CAN ALSO ACT AS THE TOUR GUIDE PROVIDED THAT HE/SHE IS OUDALIFIED TO DO SO. 10. IN THE CASE OF A DRIVER CAN ALSO ACT QUALIFIED TO DO SO. 11. THE VEHICLE THAT WA APPROVED WAS FOR THE OPERATIONS SHALL NOT BE ALTERED WITHOUT THE BOARDS APPROVAL . 12.THE AUTHORITY AND CONDITIONS CONTAINED HEREIN MAY BE REVEIWED AT ANY TIME. NOTE THESE CONDITIONS MUST BE DISPLAYED WITHIN THE VEHICLE AT ALL TIMES THR CONVEYANCE : CHARTER TYPE SERVICE NATIONAL ROUTE CODE BOARD CODE: DESTINATION : TO POINTS WITH A COMMON DESTINATION WITHIN THE BONDARIES OF THE REPUBLIC OF SOUTH AFRICA AND BACK TO POINTS WITHIN THE PROVINCE OF GAUTENG. ORIGN: FROM POINTS SITUATED WITHIN THE PROVINCE OF GAUTENG . DESCRIPTION :TRIPS MUST BE BETWEEN POINTS SITUATED WITHIN THE PROVINCE GAUTENG TO POINTS WITH A COMMON DESTINATION WITHIN THE BOUNDARIES OF

THJE REPUBLIC OF SOUTH AFRICA AND TRANSPORTING THE SAME GROUP BACK TO THE STARTING POINTS WITHIN THE PROVINCE OF GAUTENG. TIME TABLES :PRE-ARRANGED TRIPS. SERVICE CONDITIONS IMPOSED BY THE BOARD: 1.THIS OPERATING LICENCE IS SUBJECT TO ALL THE RELEVANT PROVISIONS OF THE GAUTENG PUBLIC PASSENGER ROAD TRANSPORT ACT 7 OF 2001, THE GAUTENG PUBLIC PASSENGERROAD TRANSPORT REGULATIONS OF 2002, THE NATIONAL LAND TRANSPORT TRANSITION ACT 22 OF 2000, NATIONAL ROAD TRAFFIC ACT 93 OF 1996, REGULATIONS IN TERMS OF NATIONAL ROAD TRAFFIC ACT , 1996 AND ALL THE RELEVENT LOCAL; AUTHORIES BY-LAWS WITHIN THE APPLICANTS AREA OF OPERATION. 2.A VALID CERTIFICATE OF FITNESS (COF)MUST BE SUBMITTED TO THE BOARD ON AN ANNUAL BASIS, THAT IS, ONE YEAR FROM THE DATE OF ISSUE. 3.THE VEHICLE THAT WAS APPROVED FOR THE OPERATIONS SHALL NOT BE ALTERED WITHOUT THE BOARDS APPROVAL. 4.THE PERMIT HOLDER SHALL HAVE PUBLIC PASSENGER LIABILITY INSURANCE TO THE VALUE DETERMINED BY THE BOARD, WHICH SHALL BE VALID FOR THE DURATION OF THE OPERATING LICENCE. SERVICE CONDITIONS IMPOSED BY THE BOARD: OPERATING LICENCE. 5.THE PUBLIC PASSENGER LIABILITY INSURANCE SHALL BE AVAILABLE IN THE VEHICLE GFOR INSPECTION AT ALL TIMES . 6.THE DISTINGUISHING MARK ISSUED WITH THE OPERATING LICENCE MUST BE DISPLAYED ON THE VEHICLE AT ALL TIMES IN THE MANNER PRESCRIBED 7.THE DRIVER OF THE VEHICLE MUST BE IN POSSESSION AF A VALID PROFESSIONAL DEPUTY (PEPMIT (PEPDI) DRIVING PERMIT (PRDP) 8.THIS SERVICE IS FOR THE CONVEYANCE OF GROUPS OF PASSENGERS ON PRE-ARRANGE TRIPS INCLUDING SPECIAL EVENTS WITH A CHAUFFER DRIVENVEHICLE. 9.A SPECIAL EVENT" MEANS A CULTURAL ,MARRIAGE,FUNERALS,SPORTING(SUPPORTERS OR (SUPPORTERS OR PARTICIPANTS),RECREATIONAL EVENTS, OR ANY ENTERTAINTMENT, CONFERENCE,EXHIBITION OR SHOW, WHICH IS TO OCCUR OR BE HELD ON A SPECIFICDAY OR A NUMBER OF SPECIFIC CONECUTIVE DAYS AT A PREDETERMINED VENUE OR VENUES. 10.THE VEHICLE MUST BE MARKED IN THE PRESCRIBED MANNER. 11.IN THE CASE OF LONG DISTANCE SERVICE THE HOLDER MUST KEEP IN THE VEHICLE A COMPLETE PASSENGER LIST AS PRESCRIBED, NAMELY NAME OF PASSENGER, CONTACT PERSON, CONTACT NUMBER AND ADRESS. 12.THE AUTHORITY AND CONDITIONS CONTAINED HEREIN MAY BE REVIEWED AT ANY TIME NOTE : THESE CONDITIONS MUST BE DISPLAYED WITHIN THE VEHICLE AT ALL TIMES. OP.8388247. (2) ZUMA TP ID NO 8201135779086. (3) DISTRICT: JOHANNESBURG. POSTAL ADDRESS: 24 MAVIMBELA SECTION, KATLEHONG, GERMISTON, 1468. (4) NEW APPLICATION. (5) 1 X 14 PASSENGERS. (6) THE CONVEYANCE OF ORGANISED PARTIES. (7) AUTHORITY: THE CONVEYANCE : CHARTER TYPE SERVICE NATIONAL ROUTE CODE: BOAED CODE BOAED CODE : DESTINATION: TO POINTS WITH A COMMON DESTINATION WITHIN THE BONDARIES OF THE REPUBLIC OF SOUTH AFRICA AND BACK TO POINTS WITHIN THE PROVINCE OF THE REPUBLIC OF SOUTH AFRICA AND BACK TO FOINTS WITHIN THE PROVINCE OF GAUTENG. ORIGIN : FROM POINTS SITUATED WITHIN THE PROVINCE OF GAUTENG. DESCRIPTION :TRIPS MUST BE BETWEEN POINTS SITUATED WITHIN THE PROVINCE GAUTENG TO POINTS WITH A COMMON DESTINATION WITHIN THE BOUNDARIES OF OF THE REPUBLIC OF SOUTH AFRICA AND TRANSPORTIN THE SAME GROUP BACK TO THE STARTING POINTS WITHIN THE PROVINCEOF GAUTENG. TIME TABLES:PRE-ARRANGED TRIPS . SERVICE CONDITIONS IMPOSED BY THE BOARD: 1.THIS OPERATING LICENCE IS SUBJECT TO ALL THE RELEVANT PROVISIONS OF THE GAUTENG PUBLIC PASSENGER ROAD TRANSPORT ACT 7 OF 2001,THE GAUTENG PUBLIC PASSENGER ROAD TRANSPORT REGULATIONS OF 2002,THE NATIONAL LAND TRANSPORT TRANSITION ACT 22 OF 2000,NATIONAL ROAD TRAFFIC ACT 93 OF 1996, REGULATIONS IN TERMS OF NATIONAL ROAD TRAFFIC ACT, 1996 AND ALL THE RELEVANT LOCAL AUTHORIES BY-LAWS WITHIN THE APPLICANTS AREA OF OPERATION. 2.A VALID CERTIFICATE OF FITNESS (COF) MUST BE SUBMITTED TO THE BOARD ON AN ANNUAL BASIS, THAT IS,ONE YEAR FROM THE DATE OF ISSUE. 3.THE VEHICLE THAT WAS APPROVED FOR THE OPERATIONS SHALL NOT BE ALTERED WITHOUT THE BOARGS APPROVAL. 4.THE PERMIT HOLDER SHALL HAVE PUBLIC PASSENGER LIABILITY INSURANCE TO THE VALUE DETERMINED BY THE BOARD, WHICH SHALL BE VALID FOR THE DUIRATION OF THE OPERATING LICENCE. GAUTENG. VALUE DETERMINED BY THE BOARD, WHICH SHALL BE VALID FOR THE DUIRATION OF THE OPERATING LICENCE. 5. THE PUBLIC PASSENGER LIABILITY INSURANCE SHALL BE AVAILBLE IN THE VEHICLE FOR INSPECTION AT ALL TIMES. 6. THE DISTINGUISHING MARK ISSUED WITH THE OPERATING LICENCE MUST BE DISPLAYED ON THE VEHICLE AT ALL TIMES IN THE MANNER PRESCRIBED. 7. THE DRIVER OF THE VEHICLE MUST BE IN POSSESSION OF A VALID PROFESSIONAL DRIVING PERMIT(PRDP). 8. THIS SERVICE IS FOR THE CONVEYANCE OF GROUPS OF PASSEBGERS ON PRE-ARRANGE TRIPS INCLUDING SPECIAL EVENTS WITH A CHAUFFER DRIVEN VEHICLE. 9. A "SPECIAL EVENT" MEANS A CULTURAL.MARRIAGE,FUNERALS,RELIGIOUS,SPORTING

(SUPPORTERS OR PARTICIPANTS), RECREATIONAL EVENT, OR ANY ENTERTAINTMENT, CONFERENCE.EXHIBITION OR SHOW, WHICH IS TO OCCUR OR BE HELD ON A SPECIFIC DAY OR A NUMBER OF SPECIFIC CONSECUTIVE DAYS AT A PREDETERMINED VENUE OR VENUES. 10.THE VEHICLE MUST BE MARKED IN THE PRESCRIBED MANNER. 11.IN THE CASE OF LONG DISTANCE SERVICE THE HOLDER MUST KEEP IN THE VEHICLE A COMPLETE PASSENGER LIST AS PRESCIBEB, NAMELY NAME OF PASSENGER, CONTACT PERSON, CONTACT NUMBER AND ADRRESS. 12.THE AUTHORITY AND CONDITIONS CONTAINED HEREIN MAY BE REVIEWED AT ANY TIME TIME. OP.8388252. (2) KOKOTA TS ID NO 5701190532083. (3) DISTRICT: JOHANNESBURG. POSTAL ADDRESS: 20353 UMFISANE LANE, MFUNDO PARK, VOSLOORUS, 1475. (4) NEW APPLICATION. (5) 1 X 14 PASSENGERS. (6) THE CONVEYANCE OF OTHER. (7) AUTHORITY: THE CONVEYANCE: TOURISTS SERVICE NATIONAL ROUTE CODE NOTE: THESE CONDITIONS MUST BE DISPLAYED WITHIN THE VEHICLE AT ALL TIMES. NATIONAL ROUTE CODE : BOARD CODE: DESTINATION :TO ALL TOURRIST ATTRACTIONS WITHIN THE REPUBLIC OF SOUTH AFRICA. ORIGIN: FROM POINTS WITHIN GAUTENG. DESCRIPTION : TOURIST AND THEIR PERSONAL EFFECTS FROM POINTS WITHIN GAUTENG TO TOURIST ATTRACTIONS WITHIN THE REPUBLIC OF SOUTH AFRICA AND RETURN. TIME TABLES : ON PRE-ARRANGED TRIPS. SERVICE CONDITIONS IMPOSED BY THE BOARD : 1. THIS OPERATING LICENCE IS SUBJECT TO ALL THE RELEVANT PROVISIONS OF THE GAUTENG PUBLIC PASSENGER ROAD TRANSPORT ACT 7 OF 2001, THE GAUTENG PUBLIC PASSENGER ROAD TRANSPORT REGULATIONS OF 2002, THE NATIONNAL LAND TRANSPORT TRANSITION ACT ACT 22 OF 2000, ROAD TRAFFIC ACT 93 OF 1996, REGULATION IN TERMS OF NATIONAL ROAD TRAFFIC ACT, 1996AND ALL THE RELEVANT LOCAL AUTHORITIES BY LAWS WITHIN APPLICANTS AREA OF OPERATION. 2.A VALID CERTIFICATE OF FITNESS (COF) MUST BE SUMBMITTED TO THE BOARD ON AN ANNUAL BASIS, ONE YEAR FROM THE DATE OF ISSUE. 3. THE PERMIT HOLDER SHALL HAVE PUBLIC PASSENGER INSURANCE TO THE VALUE DERTEMINED BY THE BOARD, WHICH SHALL BE VALID FOR THE DURATION OF THE OPERATING LICENCE. AFRICA. OPERATING LICENCE. 4. THE PUBLIC PASSENGER LIABILITY INSURACE SHALL BE AVAILABLE IN THE VEHICLE FOR INSPECTION AT ALL TIMES. 5. THE DISTIGUISHING MARK ISSUED WITH THE OPERATING LICENCE MUST BE DISPLAYED ON THE VEHICLE AT ALL TIMES IN THE MANNER PRESCRIBED. 6. THE DRIVER OF THE VEHICLE MUST BE IN POSSESSION OF A VALID PROFFESSIONAL DRIVING PERMIT (PRDP) 7.NO DAILY SCHEDULED SERVICES OPERATION IN ACCORDANCE WITH A WILL BE UNDERTATEN BY THE HOLDER OF THIS OPERATING LICENCE IN TERMS OF THIS AUTHORITY FROM ANY POINT REFERRED TO IN THE SAID AUTHORITY TO ANY OTHER POINT REFERRED TO HEREIN. 8. THE SAME TOURIST SHALL EMBARK AND DISEMBARK AT THE SAME POINT OF EMBARKING NOT WITHSTANDING THAT THE POINT OF EMBARKING MAY DIFFER FROM THE THE POINT REFERRED TO HEREIN. 9. THE TOURIST TRAVEL AS A GROUP AND THE TOURISTS COMPRISING SUCH A GROU SHALL EMBARK AND DISEMBARK AS A GROUP AT THE SAME POINT OF EMBARKING NO WITHSTANDING THAT THE POINT OF EMBARKING MAY DIFFER FROM THE POINT OF SHALL EMBARK AND DISEMBARK AS A GROUP AT THE SAME POINT OF EMBARKING NO WITHSTANDING THAT THE POINT OF EMBARKING MAY DIFFER FROM THE POINT OF DISEMBARKING . OPERATING LICENCE DIFFER FROM SUCH A GROUP NOT DISEMBARKING. WHEN TOURIST ARE CONVEYED THE DRIVER OF THE VEHICLE TO WHICH THIS OPERATING LICENCE RELATES OR ANY OTHER PERSON ACCOMPANYING THE TOURIST, FURNISHES SUCH TOURISTS WITH INFORMATION OR COMMENTS WITH REGARD TO ANY MATTER, SUCH A DRIVER OR ANY OTHER PERSON MUST BE REGISTERED AS A TOURIST GUIDE FOR THE RELEVANT GEOGRAPHICAL AREA IN WHICH THE CONVEYANCE TAKES PLACE OR BE REGISTERED AS A SPECIALIST TOUR GUIDE (SECTION 21 OF THE TOURISM ACT) TOUR GUIDE APPROPRIATE TO THAT AREA OR RELEVANT MATTER. 10.IN THE CASE OF A VEHICLE TRANSPORTING LESS THAN NINE PASSENGERS THE DRIVER CAN ALSO ACT AS THE TOUR GUIDE PROVIDED THAT HE/SHE IS QUALIFIED TO DO SO. 11.THE VEHICLE THAT WAS APPROVED FOR THE OPERATIONS SHALL NOT BE ALTERED WITHOUT THE BOARDS APPROVAL. 12.THE AUTHORITY AND CONDITIONS CONTAINED HEREIN MAY BE REVEIWED AT ANY TIME. DISEMBARKING ANY TIME. NOTE THESE CONDITIONS MUST BE DISPLAYED WITHIN THE VEHICLE AT ALL TIMES THR CONVEYANCE : CHARTER TYPE SERVICE NATIONAL ROUTE CODE BOARD CODE: DESTINATION : TO POINTS WITH A COMMON DESTINATION WITHIN THE BONDARIES OF THE REPUBLIC OF SOUTH AFRICA AND BACK TO POINTS WITHIN THE PROVINCE OF GAUTENG. ORIGN: FROM POINTS SITUATED WITHIN THE PROVINCE OF GAUTENG . DESCRIPTION :TRIPS MUST BE BETWEEN POINTS SITUATED WITHIN THE PROVINCE GAUTENG TO POINTS WITH A COMMON DESTINATION WITHIN THE BOUNDARIES OF

THJE REPUBLIC OF SOUTH AFRICA AND TRANSPORTING THE SAME GROUP BACK TO THE STARTING POINTS WITHIN THE PROVINCE OF GAUTENG. TIME TABLES :PRE-ARRANGED TRIPS. SERVICE CONDITIONS IMPOSED BY THE BOARD: 1.THIS OPERATING LICENCE IS SUBJECT TO ALL THE RELEVANT PROVISIONS OF THE GAUTENG PUBLIC PASSENGER ROAD TRANSPORT ACT 7 OF 2001, THE GAUTENG PUBLIC PASSENGERROAD TRANSPORT REGULATIONS OF 2002, THE NATIONAL LAND TRANSPORT TRANSITION ACT 22 OF 2000, NATIONAL ROAD TRAFFIC ACT 93 OF 1996, REGULATIONS IN TERMS OF NATIONAL ROAD TRAFFIC ACT ,1996 AND ALL THE RELEVENT LOCAL; AUTHORIES BY-LAWS WITHIN THE APPLICANTS AREA OF OPERATION. 2.A VALID CERTIFICATE OF FITNESS (COF)MUST BE SUBMITTED TO THE BOARD ON AN ANNUAL BASIS, THAT IS, ONE YEAR FROM THE DATE OF ISSUE. 3.THE VEHICLE THAT WAS APPROVED FOR THE OPERATIONS SHALL NOT BE ALTERED WITHOUT THE BOARDS APPROVAL. 4.THE PERMIT HOLDER SHALL HAVE PUBLIC PASSENGER LIABILITY INSURANCE TO THE VALUE DETERMINED BY THE BOARD, WHICH SHALL BE VALID FOR THE DURATION OF THE OPERATING LICENCE. OPERATING LICENCE. OPERATING LICENCE. 5. THE PUBLIC PASSENGER LIABILITY INSURANCE SHALL BE AVAILABLE IN THE VEHICLE GFOR INSPECTION AT ALL TIMES. 6. THE DISTINGUISHING MARK ISSUED WITH THE OPERATING LICENCE MUST BE DISPLAYED ON THE VEHICLE AT ALL TIMES IN THE MANNER PRESCRIBED 7. THE DRIVER OF THE VEHICLE MUST BE IN POSSESSION AF A VALID PROFESSIONAL DRIVING PERMIT (PRDP) 8. THIS SERVICE IS FOR THE CONVEYANCE OF GROUPS OF PASSENGERS ON PRE-ARRANGE TRIPS INCLUDING SPECIAL EVENTS WITH A CHAUFFER DRIVENVEHICLE. 9.A SPECIAL EVENT" MEANS A CULTURAL ,MARRIAGE,FUNERALS,SPORTING(SUPPORTERS OR (SUPPORTERS OR PARTICIPANTS),RECREATIONAL EVENTS, OR ANY ENTERTAINTMENT, CONFERENCE,EXHIBITION OR SHOW, WHICH IS TO OCCUR OR BE HELD ON A SPECIFICDAY OR A NUMBER OF SPECIFIC CONECUTIVE DAYS AT A PREDETERMINED VENUE OR VENUES. 10. THE VEHICLE MUST BE MARKED IN THE PRESCRIBED MANNER. 11. IN THE CASE OF LONG DISTANCE SERVICE THE HOLDER MUST KEEP IN THE VEHICLE A COMPLETE PASSENGER LIST AS PRESCRIBED, NAMELY NAME OF PASSENGER, CONTACT PERSON, CONTACT NUMBER AND ADRESS. 12. THE AUTHORITY AND CONDITIONS CONTAINED HEREIN MAY BE REVIEWED AT ANY TIME NOTE : THESE CONDITIONS MUST BE DISPLAYED WITHIN THE VEHICLE AT ALL TIMES. OP.8388253. (2) KHUMALO TE ID NO 9003065524089. (3) DISTRICT: JOHANNESBURG. POSTAL ADDRESS: 4419 MKHWANAZI STREET, ORANGE FARM, ORANGE FARM, 1984. (4) NEW APPLICATION. (5) 1 X 14 PASSENGERS. (6) THE CONVEYANCE OF ORGANISED PARTIES. (7) AUTHORITY: THE CONVEYANCE : CHARTER TYPE SERVICE NATIONAL ROUTE CODE: BOAED CODE DESTINATION: TO POINTS WITH A COMMON DESTINATION WITHIN THE BONDARIES OF THE REPUBLIC OF SOUTH AFRICA AND BACK TO POINTS WITHIN THE PROVINCE OF GAUTENG. GAUTENG. ORIGIN : FROM POINTS SITUATED WITHIN THE PROVINCE OF GAUTENG. DESCRIPTION :TRIPS MUST BE BETWEEN POINTS SITUATED WITHIN THE PROVINCE GAUTENG TO POINTS WITH A COMMON DESTINATION WITHIN THE BOUNDARIES OF OF THE REPUBLIC OF SOUTH AFRICA AND TRANSPORTIN THE SAME GROUP BACK TO THE STARTING POINTS WITHIN THE PROVINCEOF GAUTENG. TIME TABLES:PRE-ARRANGED TRIPS . SERVICE CONDITIONS IMPOSED BY THE BOARD: 1 THIS OPERATING LICENCE IS SUBJECT TO ALL THE BELEVANT DEOULSIONS OF THE OF TIME TABLES: PRE-ARRANGED TRIPS . SERVICE CONDITIONS IMPOSED BY THE BOARD: 1.THIS OPERATING LICENCE IS SUBJECT TO ALL THE RELEVANT PROVISIONS OF THE GAUTENG PUBLIC PASSENGER ROAD TRANSPORT ACT 7 OF 2001, THE GAUTENG PUBLIC PASSENGER ROAD TRANSPORT REGULATIONS OF 2002, THE NATIONAL LAND TRANSPORT TRANSITION ACT 22 OF 2000, NATIONAL ROAD TRAFFIC ACT 93 OF 1996, REGULATIONS IN TERMS OF NATIONAL ROAD TRAFFIC ACT, 1996 AND ALL THE RELEVANT LOCAL AUTHORIES BY-LAWS WITHIN THE APPLICANTS AREA OF OPERATION. 2.A VALID CERTIFICATE OF FITNESS (COF) MUST BE SUBMITTED TO THE BOARD ON AN ANNUAL BASIS, THAT IS, ONE YEAR FROM THE DATE OF ISSUE. 3.THE VEHICLE THAT WAS APPROVED FOR THE OPERATIONS SHALL NOT BE ALTERED WITHOUT THE BOARGS APPROVAL. 4.THE PERMIT HOLDER SHALL HAVE PUBLIC PASSENGER LIABILITY INSURANCE TO THE VALUE DETERMINED BY THE BOARD, WHICH SHALL BE VALID FOR THE DUIRATION OF THE OPERATING LICENCE. OPERATING LICENCE. OPERATING LICENCE. 5. THE PUBLIC PASSENGER LIABILITY INSURANCE SHALL BE AVAILBLE IN THE VEHICLE FOR INSPECTION AT ALL TIMES. 6. THE DISTINGUISHING MARK ISSUED WITH THE OPERATING LICENCE MUST BE DISPLAYED ON THE VEHICLE AT ALL TIMES IN THE MANNER PRESCRIBED. 7. THE DRIVER OF THE VEHICLE MUST BE IN POSSESSION OF A VALID PROFESSIONAL DRIVING PERMIT(PRDP). 8. THIS SERVICE IS FOR THE CONVEYANCE OF GROUPS OF PASSEBGERS ON PRE-ARRANGE TRIPS INCLUDING SPECIAL EVENTS WITH A CHAUFFER DRIVEN VEHICLE. 9. A "SPECIAL EVENT" MEANS A CULTURAL.MARRIAGE,FUNERALS,RELIGIOUS,SPORTING

(SUPPORTERS OR PARTICIPANTS), RECREATIONAL EVENT, OR ANY ENTERTAINTMENT, CONFERENCE.EXHIBITION OR SHOW, WHICH IS TO OCCUR OR BE HELD ON A SPECIFIC DAY OR A NUMBER OF SPECIFIC CONSECUTIVE DAYS AT A PREDETERMINED VENUE OR VENUES. 10.THE VEHICLE MUST BE MARKED IN THE PRESCRIBED MANNER. 11.IN THE CASE OF LONG DISTANCE SERVICE THE HOLDER MUST KEEP IN THE VEHICLE A COMPLETE PASSENGER LIST AS PRESCIBEB, NAMELY NAME OF PASSENGER, CONTACT PERSON, CONTACT NUMBER AND ADRRESS. 12.THE AUTHORITY AND CONDITIONS CONTAINED HEREIN MAY BE REVIEWED AT ANY TIME. OP.8388289. (2) THABETE PJ ID NO 4804205188080. (3) DISTRICT: JOHANNESBURG. POSTAL ADDRESS: 1257 GISA STREET, DAVEYTON, DAVEYTON, 1520. (4) NEW APPLICATION. (5) 1 X 13 PASSENGERS. (6) THE CONVEYANCE OF ORGANISED PARTIES. (7) AUTHORITY: THE CONVEYANCE : CHARTER TYPE SERVICE NATIONAL ROUTE CODE: BOAED CODE : DESTINATION: TO DOT BOAED CODE : DESTINATION: TO POINTS WITH A COMMON DESTINATION WITHIN THE BONDARIES OF THE REPUBLIC OF SOUTH AFRICA AND BACK TO POINTS WITHIN THE PROVINCE OF GAUTENG. GAUTENG. ORIGIN : FROM POINTS SITUATED WITHIN THE PROVINCE OF GAUTENG. DESCRIPTION :TRIPS MUST BE BETWEEN POINTS SITUATED WITHIN THE PROVINCE GAUTENG TO POINTS WITH A COMMON DESTINATION WITHIN THE BOUNDARIES OF OF THE REPUBLIC OF SOUTH AFRICA AND TRANSPORTIN THE SAME GROUP BACK TO THE STARTING POINTS WITHIN THE PROVINCEOF GAUTENG. TIME TABLES: PRE-ARRANGED TRIPS . GENUICE CONDUCTIONS INDOCUDE BUT THE BOARD. OF TIME TABLES: PRE-ARRANGED TRIPS . SERVICE CONDITIONS IMPOSED BY THE BOARD: 1.THIS OPERATING LICENCE IS SUBJECT TO ALL THE RELEVANT PROVISIONS OF THE GAUTENG PUBLIC PASSENGER ROAD TRANSPORT ACT 7 OF 2001, THE GAUTENG PUBLIC PASSENGER ROAD TRANSPORT REGULATIONS OF 2002, THE NATIONAL LAND TRANSPORT TRANSITION ACT 22 OF 2000, NATIONAL ROAD TRAFFIC ACT 93 OF 1996, REGULATIONS IN TERMS OF NATIONAL ROAD TRAFFIC ACT, 1996 AND ALL THE RELEVANT LOCAL AUTHORIES BY-LAWS WITHIN THE APPLICANTS AREA OF OPERATION. 2.A VALID CERTIFICATE OF FITNESS (COF) MUST BE SUBMITTED TO THE BOARD ON AN ANNUAL BASIS, THAT IS, ONE YEAR FROM THE DATE OF ISSUE. 3.THE VEHICLE THAT WAS APPROVED FOR THE OPERATIONS SHALL NOT BE ALTERED WITHOUT THE BOARGS APPROVAL. 4.THE PERMIT HOLDER SHALL HAVE PUBLIC PASSENGER LIABILITY INSURANCE TO THE VALUE DETERMINED BY THE BOARD, WHICH SHALL BE VALID FOR THE DUIRATION OF THE OPERATING LICENCE. 4.THE PERMIT HOLDER SHALL HAVE PUBLIC PASSENGER LIABILITY INSURANCE TO THE VALUE DETERMINED BY THE BOARD, WHICH SHALL BE VALID FOR THE DUIRATION OF THE OPERATING LICENCE.
5.THE PUBLIC PASSENGER LIABILITY INSURANCE SHALL BE AVAILBLE IN THE VEHICLE FOR INSPECTION AT ALL TIMES.
6.THE DISTINGUISHING MARK ISSUED WITH THE OPERATING LICENCE MUST BE DISPLAYED ON THE VEHICLE AT ALL TIMES IN THE MANNER PRESCRIBED.
7.THE DRIVER OF THE VEHICLE MUST BE IN POSSESSION OF A VALID PROFESSIONAL DRIVING PERMIT(PRDP).
8.THIS SERVICE IS FOR THE CONVEYANCE OF GROUPS OF PASSEBGERS ON PRE-ARRANGE TRIPS INCLUDING SPECIAL EVENTS WITH A CHAUFFER DRIVEN VEHICLE.
9.A "SPECIAL EVENT" MEANS A CULTURAL MARRIAGE, FUNERALS, RELIGIOUS, SPORTING (SUPPORTERS OR PARTICIPANTS), RECREATIONAL EVENT, OR ANY ENTERTAINTMENT, CONFERENCE. EXHIBITION OR SHOW, WHICH IS TO OCCUR OR BE HELD ON A SPECIFIC DAY OR A NUMBER OF SPECIFIC CONSECUTIVE DAYS AT A PREDETERMINED VENUE OR VENUES.
10.THE VEHICLE MUST BE MARKED IN THE PRESCRIBED MANNER.
11.IN THE CASE OF LONG DISTANCE SERVICE THE HOLDER MUST KEEP IN THE VEHICLE A COMPLETE PASSENGER LIST AS PRESCIBED, NAMELY NAME OF PASSENGER, CONTACT PERSON, CONTACT NUMBER AND ADRRESS.
12.THE AUTHORITY AND CONDITIONS CONTAINED HEREIN MAY BE REVIEWED AT ANY TIME. TIME. NOTE: THESE CONDITIONS MUST BE DISPLAYED WITHIN THE VEHICLE AT ALL TIMES. OP.8388300. (2) NGHONYAMA T ID NO 8006105464084. (3) DISTRICT: JOHANNESBURG. POSTAL ADDRESS: FLAT 38, DE KORTE STREET, BRAAMFONTEIN, 2001. (4) NEW APPLICATION. (5) 1 X 14 PASSENGERS. (6) THE CONVEYANCE OF ORGANISED PARTIES. (7) AUTHORITY: THE CONVEYANCE : CHARTER TYPE SERVICE NATIONAL ROUTE CODE: BOAED CODE BOAED CODE : DESTINATION: TO POINTS WITH A COMMON DESTINATION WITHIN THE BONDARIES OF THE REPUBLIC OF SOUTH AFRICA AND BACK TO POINTS WITHIN THE PROVINCE OF GAUTENG. GAUTENG. ORIGIN : FROM POINTS SITUATED WITHIN THE PROVINCE OF GAUTENG. DESCRIPTION :TRIPS MUST BE BETWEEN POINTS SITUATED WITHIN THE PROVINCE GAUTENG TO POINTS WITH A COMMON DESTINATION WITHIN THE BOUNDARIES OF OF THE REPUBLIC OF SOUTH AFRICA AND TRANSPORTIN THE SAME GROUP BACK TO THE STARTING POINTS WITHIN THE PROVINCEOF GAUTENG. OF

TIME TABLES: PRE-ARRANGED TRIPS . SERVICE CONDITIONS IMPOSED BY THE BOARD: 1.THIS OPERATING LICENCE IS SUBJECT TO ALL THE RELEVANT PROVISIONS OF THE GAUTENG PUBLIC PASSENGER ROAD TRANSPORT ACT 7 OF 2001, THE GAUTENG PUBLIC PASSENGER ROAD TRANSPORT REGULATIONS OF 2002, THE NATIONAL LAND TRANSPORT TRANSITION ACT 22 OF 2000, NATIONAL ROAD TRAFFIC ACT 93 OF 1996, REGULATIONS IN TERMS OF NATIONAL ROAD TRAFFIC ACT, 1996 AND ALL THE RELEVANT LOCAL AUTHORIES BY-LAWS WITHIN THE APPLICANTS AREA OF OPERATION. 2.A VALID CERTIFICATE OF FITNESS (COF) MUST BE SUBMITTED TO THE BOARD ON AN ANNUAL BASIS, THAT IS, ONE YEAR FROM THE DATE OF ISSUE. 3.THE VEHICLE THAT WAS APPROVED FOR THE OPERATIONS SHALL NOT BE ALTERED WITHOUT THE BOARGS APPROVAL. 4.THE PERMIT HOLDER SHALL HAVE PUBLIC PASSENGER LIABILITY INSURANCE TO THE VALUE DETERMINED BY THE BOARD, WHICH SHALL BE VALID FOR THE DUIRATION OF THE OPERATING LICENCE. VALUE DETERMINED BY THE BOARD, WHICH SHALL BE VALID FOR THE DUIRATION OF THE OPERATING LICENCE. 5.THE PUBLIC PASSENGER LIABILITY INSURANCE SHALL BE AVAILBLE IN THE VEHICLE FOR INSPECTION AT ALL TIMES. 6.THE DISTINGUISHING MARK ISSUED WITH THE OPERATING LICENCE MUST BE DISPLAYED ON THE VEHICLE AT ALL TIMES IN THE MANNER PRESCRIBED. 7.THE DRIVER OF THE VEHICLE MUST BE IN POSSESSION OF A VALID PROFESSIONAL DRIVING PERMIT(PRDP). 8.THIS SERVICE IS FOR THE CONVEYANCE OF GROUPS OF PASSEBGERS ON PRE-ARRANGE TRIPS INCLUDING SPECIAL EVENTS WITH A CHAUFFER DRIVEN VEHICLE. 9.A "SPECIAL EVENT" MEANS A CULTURAL MARRIAGE, FUNERALS, RELIGIOUS, SPORTING (SUPPORTERS OR PARTICIPANTS), RECREATIONAL EVENT, OR ANY ENTERTAINTMENT, CONFERENCE.EXHIBITION OR SHOW, WHICH IS TO OCCUR OR BE HELD ON A SPECIFIC DAY OR A NUMBER OF SPECIFIC CONSECUTIVE DAYS AT A PREDETERMINED VENUE OR VENUES. 10.THE VEHICLE MUST BE MARKED IN THE PRESCRIBED MANNER. 11.IN THE CASE OF LONG DISTANCE SERVICE THE HOLDER MUST KEEP IN THE VEHICLE A COMPLETE PASSENGER LIST AS PRESCIBED, NAMELY NAME OF PASSENGER, CONTACT PERSON, CONTACT NUMBER AND ADRRESS. PERSON, CONTACT NUMBER AND ADRRESS. 12. THE AUTHORITY AND CONDITIONS CONTAINED HEREIN MAY BE REVIEWED AT ANY TIME. NOTE: THESE CONDITIONS MUST BE DISPLAYED WITHIN THE VEHICLE AT ALL TIMES. OP.8388301. (2) NDLOVU K ID NO 7410065282083. (3) DISTRICT: JOHANNESBURG. POSTAL ADDRESS: 1043 KHOZA STREET, VOSLOORUS, BOKSBURG, 1458. (4) NEW APPLICATION. (5) 1 X 14 PASSENGERS. (6) THE CONVEYANCE OF ORGANISED PARTIES. (7) AUTHORITY: THE CONVEYANCE : CHARTER TYPE SERVICE NATIONAL ROUTE CODE: BOAED CODE BOAED CODE : DESTINATION: TO POINTS WITH A COMMON DESTINATION WITHIN THE BONDARIES OF THE REPUBLIC OF SOUTH AFRICA AND BACK TO POINTS WITHIN THE PROVINCE OF GAUTENG. ORIGIN : FROM POINTS SITUATED WITHIN THE PROVINCE OF GAUTENG. DESCRIPTION :TRIPS MUST BE BETWEEN POINTS SITUATED WITHIN THE PROVINCE GAUTENG TO POINTS WITH A COMMON DESTINATION WITHIN THE BOUNDARIES OF OF THE REPUBLIC OF SOUTH AFRICA AND TRANSPORTIN THE SAME GROUP BACK TO THE STARTING POINTS WITH A COMMON DESTINATION WITHIN THE BOUNDARIES OF OF THE REPUBLIC OF SOUTH AFRICA AND TRANSPORTIN THE SAME GROUP BACK TO THE STARTING POINTS WITHIN THE PROVINCEOF GAUTENG. TIME TABLES: PRE-ARRANGED TRIPS . SERVICE CONDITIONS IMPOSED BY THE BOARD: 1.THIS OPERATING LICENCE IS SUBJECT TO ALL THE RELEVANT PROVISIONS OF THE GAUTENG PUBLIC PASSENGER ROAD TRANSPORT ACT 7 OF 2001, THE GAUTENG PUBLIC PASSENGER ROAD TRANSPORT REGULATIONS OF 2002, THE NATIONAL LAND TRANSPORT TRANSITION ACT 22 OF 2000, NATIONAL ROAD TRAFFIC ACT 93 OF 1996, REGULATIONS IN TERMS OF NATIONAL ROAD TRAFFIC ACT, 1996 AND ALL THE RELEVANT LOCAL AUTHORIES BY-LAWS WITHIN THE APPLICANTS AREA OF OPERATION. 2.A VALID CERTIFICATE OF FITNESS (COF) MUST BE SUBMITTED TO THE BOARD ON AN ANNUAL BASIS, THAT IS, ONE YEAR FROM THE DATE OF ISSUE. 3.THE VEHICLE THAT WAS APPROVED FOR THE OPERATIONS SHALL NOT BE ALTERED WITHOUT THE BOARGS APPROVAL. 4.THE PERMIT HOLDER SHALL HAVE PUBLIC PASSENGER LIABILITY INSURANCE TO THE GAUTENG. 4. THE PERMIT HOLDER SHALL HAVE PUBLIC PASSENGER LIABILITY INSURANCE TO THE VALUE DETERMINED BY THE BOARD, WHICH SHALL BE VALID FOR THE DUIRATION OF THE OPERATING LICENCE. 5. THE PUBLIC PASSENGER LIABILITY INSURANCE SHALL BE AVAILBLE IN THE VEHICLE FOR INSPECTION AT ALL TIMES. 6. THE DISTINGUISHING MARK ISSUED WITH THE OPERATING LICENCE MUST BE DISPLAYED ON THE VEHICLE AT ALL TIMES IN THE MANNER PRESCRIBED. 7. THE DRIVER OF THE VEHICLE MUST BE IN POSSESSION OF A VALID PROFESSIONAL 7.THE DRIVER OF THE VEHICLE MUST BE IN POSSESSION OF A VALUE PROFESSIONAL DRIVING PERMIT(PRDP). 8.THIS SERVICE IS FOR THE CONVEYANCE OF GROUPS OF PASSEBGERS ON PRE-ARRANGE TRIPS INCLUDING SPECIAL EVENTS WITH A CHAUFFER DRIVEN VEHICLE. 9.A "SPECIAL EVENT" MEANS A CULTURAL.MARRIAGE, FUNERALS, RELIGIOUS, SPORTING (SUPPORTERS OR PARTICIPANTS), RECREATIONAL EVENT, OR ANY ENTERTAINTMENT, CONFERENCE.EXHIBITION OR SHOW, WHICH IS TO OCCUR OR BE HELD ON A SPECIFIC DAY OR A NUMBER OF SPECIFIC CONSECUTIVE DAYS AT A

PREDETERMINED VENUE OR VENUES. 10.THE VEHICLE MUST BE MARKED IN THE PRESCRIBED MANNER. 11.IN THE CASE OF LONG DISTANCE SERVICE THE HOLDER MUST KEEP IN THE VEHICLE A COMPLETE PASSENGER LIST AS PRESCIBEB, NAMELY NAME OF PASSENGER, CONTACT PERSON, CONTACT NUMBER AND ADRRESS. 12.THE AUTHORITY AND CONDITIONS CONTAINED HEREIN MAY BE REVIEWED AT ANY TIME. NOTE: THESE CONDITIONS MUST BE DISPLAYED WITHIN THE VEHICLE AT ALL TIMES. OP.8388312. (2) MOLEMELA LJ ID NO 5803055322087. (3) DISTRICT: JOHANNESBURG. POSTAL ADDRESS: 85 ELOFF STREET, 206 ROYAL PLACE, JOHANNESBURG, 2000. (4) NEW APPLICATION. (5) 1 X 22 PASSENGERS. (6) THE CONVEYANCE OF ORGANISED PARTIES. (7) AUTHORITY: THE CONVEYANCE : CHARTER TYPE SERVICE NATIONAL ROUTE CODE: BOAED CODE : DESTINATION: TO POINTS WITH A COMMON DESTINATION WITHIN THE BONDARIES OF THE REPUBLIC OF SOUTH AFRICA AND BACK TO POINTS WITHIN THE PROVINCE OF GAUTENG. GAUTENG. ORIGIN : FROM POINTS SITUATED WITHIN THE PROVINCE OF GAUTENG. DESCRIPTION :TRIPS MUST BE BETWEEN POINTS SITUATED WITHIN THE PROVINCE GAUTENG TO POINTS WITH A COMMON DESTINATION WITHIN THE BOUNDARIES OF OF THE REPUBLIC OF SOUTH AFRICA AND TRANSPORTIN THE SAME GROUP BACK TO THE STARTING POINTS WITHIN THE PROVINCEOF GAUTENG. TIME TABLES:PRE-ARRANGED TRIPS . SERVICE CONDITIONS IMPOSED BY THE BOARD: OF TIME TABLES: PRE-ARRANGED TRIPS . SERVICE CONDITIONS IMPOSED BY THE BOARD: 1.THIS OPERATING LICENCE IS SUBJECT TO ALL THE RELEVANT PROVISIONS OF THE GAUTENG PUBLIC PASSENGER ROAD TRANSPORT ACT 7 OF 2001, THE GAUTENG PUBLIC PASSENGER ROAD TRANSPORT REGULATIONS OF 2002, THE NATIONAL LAND TRANSPORT TRANSITION ACT 22 OF 2000, NATIONAL ROAD TRAFFIC ACT 93 OF 1996, REGULATIONS IN TERMS OF NATIONAL ROAD TRAFFIC ACT, 1996 AND ALL THE RELEVANT LOCAL AUTHORIES BY-LAWS WITHIN THE APPLICANTS AREA OF OPERATION. 2.A VALID CERTIFICATE OF FITNESS (COF) MUST BE SUBMITTED TO THE BOARD ON AN ANNUAL BASIS, THAT IS, ONE YEAR FROM THE DATE OF ISSUE. 3.THE VEHICLE THAT WAS APPROVED FOR THE OPERATIONS SHALL NOT BE ALTERED WITHOUT THE BOARGS APPROVAL. 4.THE PERMIT HOLDER SHALL HAVE PUBLIC PASSENGER LIABILITY INSURANCE TO THE VALUE DETERMINED BY THE BOARD, WHICH SHALL BE VALID FOR THE DUIRATION OF THE OPERATING LICENCE. OPERATING LICENCE. 5.THE PUBLIC PASSENGER LIABILITY INSURANCE SHALL BE AVAILBLE IN THE VEHICLE FOR INSPECTION AT ALL TIMES. 6.THE DISTINGUISHING MARK ISSUED WITH THE OPERATING LICENCE MUST BE DISPLAYED ON THE VEHICLE AT ALL TIMES IN THE MANNER PRESCRIBED. 7.THE DRIVER OF THE VEHICLE MUST BE IN POSSESSION OF A VALID PROFESSIONAL DRIVING PERMIT(PRDP). 8.THIS SERVICE IS FOR THE CONVEYANCE OF GROUPS OF PASSEBGERS ON PRE-ARRANGE TRIPS INCLUDING SPECIAL EVENTS WITH A CHAUFFER DRIVEN VEHICLE. 9.A "SPECIAL EVENT" MEANS A CULTURAL.MARRIAGE,FUNERALS,RELIGIOUS,SPORTING (SUPPORTERS OR PARTICIPANTS),RECREATIONAL EVENT,OR ANY ENTERTAINTMENT,CONFERENCE.EXHIBITION OR SHOW,WHICH IS TO OCCUR OR BE HELD ON A SPECIFIC DAY OR A NUMBER OF SPECIFIC CONSECUTIVE DAYS AT A PREDETERMINED VENUE OR VENUES. 10.THE VEHICLE MUST BE MARKED IN THE PRESCRIBED MANNER. 11.IN THE CASE OF LONG DISTANCE SERVICE THE HOLDER MUST KEEP IN THE VEHICLE A COMPLETE PASSENGER LIST AS PRESCIBED,NAMELY NAME OF PASSENGER,CONTACT PERSON,CONTACT NUMBER AND ADRRESS. 12.THE AUTHORITY AND CONDITIONS CONTAINED HEREIN MAY BE REVIEWED AT ANY TIME. OPERATING LICENCE TIME. NOTE: THESE CONDITIONS MUST BE DISPLAYED WITHIN THE VEHICLE AT ALL TIMES. OP.8388318. (2) LOBELENI TRADING ENTERPRISE CC ID NO 200803060323. (3) DISTRICT: JOHANNESBURG. POSTAL ADDRESS: NR-14 VOLTA STREET C W-2, VANDERBIJLPARK, VANDERBIJLPARK, 1911. (4) NEW APPLICATION. (5) 1 X 14 PASSENGERS. (6) THE CONVEYANCE OF TOURISTS. (7) AUTHORITY: THE CONVEYANCE: TOURISTS SERVICE NATIONAL ROUTE CODE : BOARD CODE: BOARD CODE: DESTINATION : TO ALL TOURRIST ATTRACTIONS WITHIN THE REPUBLIC OF SOUTH AFRICA. ORIGIN: FROM POINTS WITHIN GAUTENG. DESCRIPTION : TOURIST AND THEIR PERSONAL EFFECTS FROM POINTS WITHIN GAUTENG TO TOURIST ATTRACTIONS WITHIN THE REPUBLIC OF SOUTH AFRICA AND RETURN. TIME TABLES : ON PRE-ARRANGED TRIPS. SERVICE CONDITIONS IMPOSED BY THE BOARD : 1. THIS OPERATING LICENCE IS SUBJECT TO ALL THE RELEVANT PROVISIONS OF THE GAUTENG PUBLIC PASSENGER ROAD TRANSPORT ACT 7 OF 2001, THE GAUTENG PUBLIC PASSENGER ROAD TRANSPORT REGULATIONS OF 2002, THE NATIONNAL LAND TRANSPORT TRANSITION ACT ACT 22 OF 2000, ROAD TRAFFIC ACT 93 OF 1996, REGULATION IN AFRICA.

TERMS OF NATIONAL ROAD TRAFFIC ACT, 1996AND ALL THE RELEVANT LOCAL AUTHORITIES BY LAWS WITHIN APPLICANTS AREA OF OPERATION. 2.A VALUE CERTIFICATE OF FITNESS (COF) MUST BE SUMMMITTED TO THE BOARD ON AN ANNUAL BASIS, ONE YEAR FROM THE DATE OF ISSUE. 3. THE PERMIT HOLDER SHALL HAVE PUBLIC PASSENGER INSURANCE TO THE VALUE DERTEMINED BY THE BOARD, WHICH SHALL BE VALUD FOR THE DURATION OF THE OPERATING LICENCE. 4. THE PUBLIC PASSENGER LIABILITY INSURACE SHALL BE AVAILABLE IN THE VEHICLE FOR INSPECTION AT ALL TIMES. 5. THE DISTIGUISHING MARK ISSUED WITH THE OPERATING LICENCE MUST BE DISPLAYED ON THE VEHICLE AT ALL TIMES. IN THE MANNER PRESCRIBED. 6. THE DRIVER OF THE VEHICLE MUST BE IN FOSSESSION OF A VALUD PROFFESSIONAL DRIVING PERMIT (PROP) 7.NO DALLY SCHEDULED SERVICES OPERATION IN ACCORDANCE WITH A WILL BE UNDERTATEN BY THE HOLDER OF THIS OPERATING LICENCE IN TERMS OF THIS AUTHORITY FROM ANY POINT REFERRED TO IN THE SAID AUTHORITY TO ANY OTHER POINT REFERED TO HEREIN. 8. THE SAME TOURIST SHALL EMBARK AND DISEMBARK AT THE SAME POINT OF EMBARKING NOT WITHSTANDING THAT THE POINT OF EMBARKING MAY DIFFER FROM THE THE POINT REFERRED TO HEREIN. 9. THE TOURIST TRAVEL AS A GROUP AND THE TOURISTS COMPRISING SUCH A GROUP SHALL EMBARK AND DISEMBARK AS A GROUP AT THE SAME POINT OF EMBARKING NOT WITHSTANDING THAT THE POINT OF EMBARKING MAY DIFFER FROM THE TOURIST ARE CONVEYED THE DRIVER OF THE VEHICLE TO WHICH THIS OFFRATING LICENCE RELATES OR ANY OTHER PERSON ACCOMPANYING THE TOURIST, FURNISHES SUCH TOURISTS WITH INFORMATION OR COMMENTS WITH REGARD TO ANY MATTER, SUCH A DURIVER OR ANY OTHER PERSON MUST BE REGISTERED AS A TOURIST GUIDE FOR THE RELEVANT GEOGRAPHICAL AREA IN WHICH THE CONVEXANCE TAKES PLACE OR BE REGISTERED AS A SPECIALIST TOUR GUIDE (SECTION 21 OF THE TOURIST ALL THE POINT OF EMPORIATE TO THAT AREA OR RELEVANT MATTER. 10. IN THE CASE OF A VEHICLE TRANSPORTING LESS THAN NINCE PASSENGERS THE DRIVER CAN ALSO ACT AS THE TOUR GUIDE FROVIDED THAT HE/SHE IS OUALIFTED TO DO SO. 11. THE VEHICLE THAT WAS APPROVED FOR THE

5) 1 x 13 (Seating)

- 1) AOGPGP01101192) S D GAREGAE 5409215328087 5
- 3) 2433 MOSIDI STREET, BEKKERSAL, BEKKERSDAL, 1779 GREATER WESTONARIA TRANSPORT SERVICES

Gazette Number: WR30 (18 Apr 2012)

- 4) not available New OL
- 6)
- 7.1.) Proposed List of Routes
- 7.1.1.) Minibus taxi-type service
- 7.1.1.1. BEKKERSDAL MAIN TAXI RANK KHOMO-EA-HLABA (Origin), LIBANON MINE TAXI RANK (Destination) -GPWRDMGWTS0513(1001H51001GZ00050376)FROM BEKEKRSDAL MAIN RANK, LOAD, TURN LEFT INTO KHOMO-EA-HLABA STREET, PROCEED TO R28 ROAD,TURN LEFT INTO R28, TURN RIGHT INTO VANDERBIJL STREET, TURN LEFT AND PROCEED OVER THE RAIL-WAY CROSSING,THEN TURN RIGHT AND LEFT THEN PROCEED STRAIGHT AND TURN RIGHT INTO BRIDGES STREET, PROCEED STRAIGHT TO LIBANON MINE TAXI RANK, DROP OFF AND LOAD

RETURN USING SAME ROUTE BACK TO BEKKERSDAL

- 7.1.1.2. BEKKERSDAL MAIN TAXI RANK KHOMO-EA-HLABA (Origin), POORTJIE MAIN TAXI RANK (Destination) -GWRDMGWTS0539(1001H51001H000050377)FROM BEKKERSDAL KHOMO-EA-HLABA TAXI RANK, LOAD, TURN LEFT INTO KHOMO-EA-HLABA STREET, PROCEED AND TURN LEFT INTO R28, PROCEED PASS FOURWAY STOP (JHB-POTCH), PROCEED ON R28 AND ENTER POORTJIE MAIN TAXI RANK, DROP OFF AND LOAD AND BACK USING SAME ROUTE TO BEKKERSDAL VIA WESTONARIA
- 7.1.1.3. BEKKERSDAL MAIN TAXI RANK KHOMO-EA-HLABA (Origin), KLOOF MINE TAXI RANK (Destination) -GPWRDMGWTS0519(1001H51001GX00050378)FROM BEKKERSDAL MAIN RANK INTO KHOMO-EA-HLABA STREET, LOAD, TURN LEFT INTO R28, PROCEED PAST SIMUNYE SETTLEMENT INTO FOURWAY STOP, THEN TURN RIGHT INTO N12, PROCEED TILL PROTEA, DROP OFF AND LOAD ALONG THE ROAD, PROCEED TILL LIBANON PRIVATE ROAD, DROP OFF AND PICK UP ALONG THE ROAD, PROCEED AND TURN LEFT INTO GLENHARVIE PRIVATE ROAD, PROCEED AND TURN LEFT INTO BARNSKLOOF DRIVE, DROP OFF AND PICK UP NEXT TO TOTAL GARAGE, PROCEED AND DROP OFF ALONG THE ROAD TILL STOP SIGN, THEN TURN LEFT INTO WATERSKLOOF STREET, PROCEED PASSING FOUR-WAY STOP, TURN RIGHT INTO BLOMSKLOOF STREET, DROP OFF AND PICK UP AT SPAR, PROCEED AND TURN RIGHT INTO DEVILLIERS KLOOF STREET, DROP OFF AND PICK UP TILL T-JUNCTION, TURN LEFT INTO PROTEA STREET, PROCEED AND DROP OFF AND PICK UP TILL PINE STREET AND RETURN THE SAME ROUTE, TURN LEFT INTO GLENHARVIE/KLOOF PRIVATE ROAD, PROCEED PASS KLOOF MINE OFFICES, DROP OFF AND PICK UP ALONG THE ROAD, PROCEED TO THREE WAY STOP AND TURN LEFT INTO KLOOF MINE TAXI RANK, DROP OFF AND LOAD AND BACK THE SAME ROUTE.
- 7.1.1.4. BEKKERSDAL MAIN TAXI RANK KHOMO-EA-HLABA (Origin), ELISBURG MINE TAXI RANK (Destination) -GPWRDMGWTS0518(1000141001GW00050379)FROM BEKKERSDAL MAIN RANK INTO KHOMO-EA-HLABA STREET, LOAD; PROCEED TO R28 ROAD, TURN LEFT INTO R28, THEN PROCEED STRAIGHT AND CROSS THE FOUR WAY STOP, DROP OFF AND PICK UP, THEN TURN RIGHT INTO A ROAD WHICH PASSES HILLSHAVEN, THEN TURN LEFT INTO A ROAD LEADING TOWARD THE MINE AND TURN LEFT INTO A PRIVATE MINE ROAD LEADING TO ELISBURG MINE RANK AND RETURN THE SAME ROUTE
- 7.1.1.5. BEKKERSDAL MAIN TAXI RANK KHOMO-EA-HLABA (Origin), POORTJIE MAIN TAXI RANK (Destination) -GPWRDMGWTS0516(1000141001H000050380)FROM BEKKERSDAL MAIN RANK KHOMO-EA-HLABA STREET, LOAD, TURN LEFT INTO R28, PROCEED PAST SIMUNYE SETTLEMENT, PROCEED PASS FOUR WAY STOP, PROCEED ALONG R28 TO ENGEN GARAGE, DROP OFF AND PICK UP, THEN PROCEED STRAIGHT ALONG A ROAD LEADING TO VEREENIGING THEN TURN LEFT INTO A ROAD LEADING TO POORTJIE TAXI RANK, DROP OFF AND LOAD AND RETURN THE SAME ROUTE.
- 7.1.1.6. WESTONARIA MAIN TAXI RANK (DAVIES STREET) (Origin), WESTERN AREAS MINE MAIN TAXI RANK (Destination) - GPWRDMGWTS0508(1000141001GV00050381)FROM WESTONARIA DAVIES STREET RANK, LOAD, PROCEED INTO PRESIDENT STREET, PROCEED INTO VAN RIEBECK STREET, PROCEED INTO NEPTUNUS STREET, THEN TURN RIGHT INTO R28, PROCEED AND TURN LEFT INTO N12, THEN TURN RIGHT INTO A PRIVATE ROAD LEADING STRAIGHT TO WESTERN AREAS MINE TAXI RANK, DROP OFF AND LOAD AND RETURN THE SAME ROUTE.
- 7.1.1.7. BEKKERSDAL MAIN TAXI RANK KHOMO-EA-HLABA (Origin), LEEUDOORN MINE TAXI RANK (Destination) -GPWRDMGWTS0533(1000141001GY00050382)FROM BEKKERSDAL MAIN RANK, LOAD, TURN LEFT INTO KHOMO-EA-HLABA STREET, PROCEED AND TURN LEFT INTO R28, THEN TURN RIGHT INTO N12, TURN LEFT INTO PRIVATE ROAD PASSING GLENHARVIE, THEN TURN RIGHT INTO LEEUDORN MINE TAXI RANK, DROP OFF AND LOAD.

AND RETURN SAME ROUTE

- 7.1.1.8. BEKKERSDAL MAIN TAXI RANK KHOMO-EA-HLABA (Origin), LIBANON MINE TAXI RANK (Destination) -GPWRDMGWTS0534(1000141001GZ00050383)FROM BEKEKRSDAL MAIN RANK, LOAD, TURN LEFT INTO KHOMO-EA-HLABA STREET, PROCEED AND TURN LEFT INTO R28, TURN RIGHT INTO VANDERBIJL STREET, TURN LEFT AND PROCEED OVER RAILWAY LINE, TURN RIGHT INTO BRIDGES STREET, THEN PROCEED STRAIGHT TO LIBANON MINE TAXI RANK, DROP OFF AND LOAD RETURN USING SAME ROUTE BACK TO BEKKERSDAL
- 7.1.1.9. BEKKERSDAL MAIN TAXI RANK KHOMO-EA-HLABA (Origin), KLOOF MINE TAXI RANK (Destination) -GWRDMGWTS0536(1000141001GX00050384)FROM BEKKERSDAL MAIN RANK, LOAD, TURN LEFT INTO KHOMO-EA-HLABA STREET, PROCEED AND TURN LEFT INTO R28, TURN RIGHT INTO N12, THEN TURN LEFT INTO ROAD PASSING GLENHARVIE, THEN TURN LEFT INTO PRIVATE ROAD LEADING STRAIGHT TO KLOOF MINE TAXI RANK, DROP OFF AND LOAD AND RETURN BACK SAME ROUTE
- 7.1.1.1 BEKKERSDAL MAIN TAXI RANK KHOMO-EA-HLABA (Origin), CARLETONVILLE MAIN TAXI RANK (Destination) -GPWRDMGWTS0535(10001410000M10050385)FROM BEKKERSDAL MAIN RANK, LOAD, TURN LEFT INTO KHOMO-EA-HLABA STREET, PROCEED AND TURN LEFT INTO R28, PROCEED TILL FOUR-WAY STOP (JHB-POTCH), TURN RIGHT INTO N12 WEST, PROCEED AND TURN RIGHT INTO R501, PROCEED UNTIL FOUR-WAY STOP, TURN RIGHT INTO ADNEW STREET, PROCEED OVER RAILWAY LINE INTO AGATE STREET, PROCEED ACROSS ANNAN ROAD, PROCEED INTO ONXY AVENUE, THEN TURN LEFT INTO CARLETONVILLE TAXI RANK, DROP OFF AND LOAD AND BACK THE SAME ROUTE
- 7.1.1.1 BEKKERSDAL MAIN TAXI RANK KHOMO-EA-HLABA (Origin), ELISBURG MINE TAXI RANK (Destination) -GPWRDMGWTS0537(1000141001GW00050386)FROM BEKKERSDAL MAIN RANK, LOAD, TURN LEFT INTO KHOMO-EA-HLABA STREET, PROCEED AND TURN LEFT INTO R28,TURN RIGHT INTO N12, PROCEED STRAIGHT UNTIL TURNING RIGHT INTO ROAD PASSING HILLSHAVEN, TURN LEFT INTO ROAD LEADING TO ELISBURG MINE TAXI RANK, DROP OFF AND LOAD AND RETURN BACK TO BEKKERSDAL PASS WESTONARIA
- 7.1.1.1 BEKKERSDAL MAIN TAXI RANK KHOMO-EA-HLABA (Origin), VENTERSPOST AND TOWNSHIP PICK UP POINT NEXT TO POST OFFICE (Destination) - GPWRDMGWTS0532(1000141001H100050387)FROM BEKKERSDAL MAIN RANK, LOAD, TURN LEFT INTO KHOMO-EA-HLABA STREET, PROCEED STRAIGHT AND PASS THE R28, TURN RIGHT INTO A ROAD LEADING TO VENTERSPOST, PROCEED AND DROP OFF AT STOP SIGN, TURN RIGHT INTO VENTERSPOST PRIVATE ROAD, PROCEED AND ENTER VENTERSPOST TOWNSHIP TEMPORARY TAXI RANK NEXT TO POST OFFICE, DROP OFF AND LOAD. RETURN BACK THE SAME ROUTE
- 7.1.1.1 BEKKERSDAL MAIN TAXI RANK KHOMO-EA-HLABA (Origin), LERATON HOSPITAL TAXI RANK (Destination) -GPWRDMGWTS0531(1000141001H910050388)FROM BEKKERSDAL MAIN RANK, LOAD, TURN LEFT INTO KHOMO-EA-HLABA STREET, TURN LEFT INTO PANYA-PANYA STREET, PROCEED TO THE NORTH WEST EXIT, TURN RIGHT INTO THE ROAD BETWEEN R28 & R558, THEN STRAIGHT AND TURN LEFT INTO R559. THEN STRAIGHT AND PASS A FOURWAY STOP, AND LEFT INTO LERATONG HOSPITAL MAIN TAXI RANK, DROP OFF AND LOAD. AND RETURN SAME ROUTE
- 7.1.1.1 BEKKERSDAL MAIN TAXI RANK KHOMO-EA-HLABA (Origin), COOKE 1, 2,3 & DOORNKOP MINE TAXI RANK (Destination) - GPWRDMGWTS0530(1000141001HA10050389)FROM BEKKERSDAL MAIN RANK, LOAD, TURN LEFT INTO KHOMO-EA-HLABA STREET, TURN LEFT INTO PANYA-PANYA STREET, THEN PROCEED TOWARDS THE NORTH-WEST, EXIT INTO THE ROAD BETWEEN R28 & R559, THEN TURN RIGHT INTO COOKE 2 MINE RANK, DROP OFF AND LOAD, PROCEED TO COOKE 3 MINE RANK, DROP OFF AND LOAD, PROCEED TO COOKE 1 MINE RANK, DROP OFF AND LOAD, RETURN BACK TO R559, PROCEED AND TURN LEFT INTO R558, PROCEED AND RETURN THE SAME ROUTE TO BEKKERSDAL
- 7.1.1.1 BEKKERSDAL MAIN TAXI RANK KHOMO-EA-HLABA (Origin), LENASIA & BARA MAIN TAXI RANK (STATRADE ROUTE MALL) (Destination) - GPWRDMGWTS0521(1000141001H200050390)FROM BEKKERSDAL MAIN RANK, RIGHT INTO KHOMO-EA-HLABA STREET, LOAD, THEN TURN LEFT INTO R28, THEN TURN LEFT INTO N12 LEADING TO JOHANNESBURG, THEN TURN RIGHT INTO R558 LEADING TO LENASIA, THEN TURN LEFT AND PROCEED OVER THE RAILWAY CROSSING, PROCEED TO MAIN RANK TRADE ROUTE MALL, DROP OFF, THEN BACK TO N12 LEADING TO JOHANNESBURG, THEN TURN LEFT INTO OLD POTCHEFSTROOM ROAD, STRAIGHT, PASS PROTEA GARDENS MALL, DROP OFF, PROCEED TO MOROKA POLICE STATION, DROP OFF ALONG THE ROAD, PROCEED TO PIMVILLE, DROP OFF, PROCEED TO BARAGWANATH TAXI RANK, DROP OFF AND LOAD AND RETURN THE SAME ROUTE.

- 7.1.1.1 BEKKERSDAL MAIN TAXI RANK KHOMO-EA-HLABA (Origin), WESTERN AREAS MINE MAIN TAXI RANK (Destination) - GPWRDMGWTS0517(1000141001GV00050391)FROM BEKKERSDAL MAIN RANK KHOMO-EA-HLABA STREET, LOAD, TURN LEFT INTO R28 PROCEED, PROCEED PAST SIMUNYE SETTLEMENT, PROCEED TO FOUR WAY STOP, DROP OFF AND LOAD THEN TURN LEFT INTO N12, THEN TURN RIGHT INTO A PRIVATE ROAD LEADING STRAIGHT TO WESTERN AREAS MINE TAXI RANK, DROP OFF AND LOAD AND RETURN THE SAME ROUTE
- 7.1.1.1 BEKKERSDAL MAIN TAXI RANK KHOMO-EA-HLABA (Origin), WESTONARIA MAIN TAXI RANK (EDWARD STREET) (Destination) - GPWRDMGWTS0505(1000141001GU00050392)FROM BEKKERSDAL MAIN TAXI RANK, LOAD, TURN RIGHT INTO KHOMO-EA-HLABA STREET, PROCEED AND TURN LEFT INTO R28, PROCEED AND TURN RIGHT INTO VAN DER BEIJL STREET. DROP OFF AND PICK UP, PROCEED TO GRINAKER, DROP OFF AND PICK UP, THEN TURN LEFT TO RAILWAY CROSSING, THEN TURN RIGHT INTO INDUSTRIAL AREA INTO DARFCALL STREET, PROCEED AND TURN LEFT INTO EDWARD AVENUE, PROCEED AND TURN RIGHT INTO THE WESTONARIA EDWARD STREET TAXI RANK. DROP OFF AND LOAD.

RETURN THE SAM EROUTE

ALTERNATIVELY: FROM R28, DROP OFF AT REAKAGA ROAD, PROCEED AND TURN BACK INTO EDWARD STREET, PROCEED ON EDWARD AND DROP OFF ALONG THE ROAD, PROCEED UNTIL YOU EBTER THE WESTONARION EDWARD STREET TAXI RANK

RETURN: TURN RIGHT INTO FORBES STREET, TURN LEFT INTO BOTHA STREET, TURN RIGHT INTO EDWARD STREET, AND PROCEED THROUGH THE SAME ROUTE TO BEKKERSDAL MAIN TAXI RANK.

- 7.1.1.1 BEKKERSDAL MAIN TAXI RANK KHOMO-EA-HLABA (Origin), CARLETONVILLE MAIN TAXI RANK (Destination) -GPWRDMGWTS0529(10001410000M10050393)FROM BEKKERSDAL TAXI RANK ON KHOMO-EA-HLABA STREET, LOAD, TURN LEFT INTO R28, PROCEED PAST SIMUNYE SETTLEMENT UNTIL FOURWAY STOP (JOHANNESBURG-POTCHEFSTROOM). TURN RIGHT INTO N12 WEST, PROCEED AND TURN RIGHT INTO R501, PROCEED TO COROBRICK, DROP OFF, PROCEED TO EAST-DRIEFONTEIN ROAD, DROP OFF, PROCEED TO WEST-DRIEFONTEIN ROAD, DROP OFF, PROCEED TO FOURWAY STOP, TURN RIGHT INTO AGNEW ROAD, PROCEED OVER RAILWAY LINE INTO AGATE STREET, PROCEED PASS ANNAN ROAD, THEN TURN INTO ONXY AVENUE, AND THEN TURN LEFT INTO CARLETONVILLE TAXI RANK, DROP OFF AND LOAD AND BACK THE SAME ROUTE
- 7.1.1.1 BEKKERSDAL MAIN TAXI RANK KHOMO-EA-HLABA (Origin), JOHANNESBURG WANDERES MAIN RANK (Destination) - GPWRDMGWTS0524(1000141001H600050394)FROM BEKKERSDAL TAXI RANK, LOAD, PROCEED INTO KHOMO-EA-HLABA STREET, PROCEED PASS BEKKERSDAL WEST CLINIC UNTIL STOP SIGN, TURN RIGHT INTO R28. AT THE FOUR-WAY STOP, TURN LEFT INTO N12, PROCEED PASS ZUURBEKOM GARAGE, DROP OFF AND PICK UP, PROCEED TO LENZ N12 ROBOT, DROP OFF ALONG THE ROAD, PROCEED PASS THE SOWETO TURN-OFF, PROCEED ON N12, TURN LEFT INTO M2 EAST AND THEN TURN INTO RISSIK STREET. TURN RIGHT INTO BREE STREET AND THEN TURN LEFT INTO WANDERERS STREET, PROCEED AND ENTER WANDERES TAXI RANK. DROP OFF AND LOAD AND BACK THE SAME ROUTE.
- 7.1.1.2 BEKKERSDAL MAIN TAXI RANK KHOMO-EA-HLABA (Origin), MACHAENENG TAXI RANK (Destination) -GPWRDMGWTS0547(1000141001H800050395)FROM BEKKERSDAL TAXI RANK, LOAD, TURN LEFT INTO KHOMO-EA-HLABA STREET, PROCEED AND TURN LEFT INTO R28 TO VEREENIGING, PROCEED AND PASS THE JHB-POTCH FOUR-WAY STOP. PROCEED ON R28 AND TURN LEFT INTO GOLDEN HIGHWAY, AND TURN RIGHT INTO EVATON. COLLECT HAWKERS FROM THE FOLLOWING ADDRESS – 293 AVENDAL RD, 276 BATES ROAD, 293 WEST ROAD, 380 AVONDAL ROAD, 277 AVONDAL RD BACK THE SAME ROUTE
- 7.1.1.2 WESTONARIA MAIN TAXI RANK (FORGES STREET) (Origin), RANDFONTEIN STATION MAIN TAXI RANK (Destination) - GPWRDMGWTS0501(1001GT1001G110050397)FROM WESTONARIA FORBES STREET MAIN TAXI RANK, LOAD, PROCEED INTO FORBES STREET, PROCEED INTO BOTHA STREET, PROCEED TO EDWARD STREET, PROCEED INTO R28, DROP-OFF AND LOAD NEXT TO SEGAETSHO ROAD, PROCEED TO NGQONYELA STREET, DROP -OFF AND PICK UP, PROCEED TO FOUR WAYS STOP, DROP OFF, PROCEED TO RANDFONTEIN MAIN REEF ROAD AND THEN TURN LEFT INTO TWEEDE STREET, TURN RIGHT INTO VILLAGE STREET, DROP OFF, PROCEED TO SUTHERLAND STREET, TURN RIGHT INTO RANDFONTEIN STATION MAIN TAXI RANK, DROP OFF AND LOAD. RETURN THE SAME ROUTE
- 7.1.1.2 BEKKERSDAL MAIN TAXI RANK KHOMO-EA-HLABA (Origin), RANDFONTEIN STATION MAIN TAXI RANK (Destination) - GPWRDMGWTS0525(1000141001G110050398)FROM KHOMO-EA-HLABA STREET, LOAD, TURN RIGHT INTO R28 TO RANDFONTEIN, PROCEED TO PELZVALLEY ROAD, DROP OFF AND PICK UP ALONG THE ROAD, PROCEED TO SEGAETSHO ROAD, DROP OFF AND PICK UP, PROCEED TO NGQONYELA STREET, DROP

OFF AND PICK UP, PROCEED TO FOUR WAY STOP, DROP OFF, PROCEED TO RANDFONTEIN MAIN REEF ROAD, TURN LEFT INTO TWEEDE STREET, AND TURN RIGHT INTO VILLAGE STREET, DROP OFF, PROCEED TO SUTHERLAND STREET, TURN LEFT AND ENTER RANDFONTEIN STATION MAIN TAXI RANK, DROP OFF AND LOAD AND RETURN SAME ROUTE.

- 7.1.1.2 WESTONARIA MAIN TAXI RANK (DAVIES STREET) (Origin), LEEUDOORN MINE TAXI RANK (Destination) -GPWRDMGWTS0512(1000VO1001GY00050399)FROM WESTONARIA DAVIES STREET MAIN RANK, LOAD, TURN LEFT INTO PRESIDENT STEIN STREET, PROCEED AND TURN RIGHT INTO VAN BIEBEEK STREET, TURN RIGHT INTO JAN BLIGNAUT ROAD, PROCEED AND JOIN N12 LEADING TO POTCEFSTROOM, THEN TURN LEFT INTO A PRIVATE ROAD, DROP OFF AND LOAD, PROCEED PASS GLENHARVIE, THEN TURN RIGHT INTO A PRIVATE ROAD LEADING TO LEEUDORN MINE TAXI RANK, DROP OFF AND LOAD AND RETURN THE SAME ROUTE
- 7.1.1.2 WESTONARIA MAIN TAXI RANK (DAVIES STREET) (Origin), POORTJIE MAIN TAXI RANK (Destination) -GPWRDMGWTS0515(1000VO1001H000050400)FROM WESTONARIA DAVIES STREET RANK, LOAD, PROCEED INTO PRESIDENT STREET, PROCEED INTO NEPTUNUS STREET, THEN TURN RIGHT INTO R28, PROCEED PASS FOUR WAY STOP, ALONG R28 DROP OFF, PROCEED TO ENGEN GARAGE DROP OFF AND PICK UP, PROCEED TO JACHFONTEIN, DROP OFF AND PICK UP, PROCEED AND TURN LEFT INTO A ROAD LEADING TO POORTJIE MAIN RANK, DROP OFF AND LOAD AND RETURN THE SAME ROUTE
- 7.1.1.2 BEKKERSDAL MAIN TAXI RANK KHOMO-EA-HLABA (Origin), WESTERN AREAS MINE MAIN TAXI RANK (Destination) - GPWRDMGWTS0538(1000VO1001GV00050401)FROM BEKKERSDAL MAIN TAXI RANK, LOAD, TURN LEFT INTO KHOMO-EA-HLABA STREET, TURN LEFT INTO R28, PROCEED PAST SIMUNYE SETTLEMENT, TURN LEFT INTO N12, THEN TURN RIGHT INTO PRIVATE ROAD LEADING TO WESTERN AREAS MINE TAXI RANK, DROP OFF AND LOAD. AND RETURN THE SAME ROUTE
- 7.1.1.2 WESTONARIA MAIN TAXI RANK (DAVIES STREET) (Origin), ELISBURG MINE TAXI RANK (Destination) -GPWRDMGWTS0509(1000VO1001GW00050402)FROM WESTONARIA DAVIES STREET RANK, LOAD, PROCEED INTO PRESIDENT STREET, PROCEED INTO VAN RIEBEECK STREET, PROCEED INTO NEPTUNUS STREET, THEN TURN RIGHT INTO R28, PROCEED PASS FOUR WAY STOP, DROP OFF AND PICK UP ALONG R28, PROCEED INTO R28 ROAD LEADING TO VEREENIGING, THEN TURN RIGHT INTO A PRIVATE ROAD PASSING HILLSHAVEN, DROP OFF AND PICK UP, THEN PROCEED INTO D1520 ROAD, TURN LEFT INTO A PRIVATE ROAD LEADING TO ELISBURG MINE TAXI RANK. DROP OFF AND LOAD AND RETURN THE SAME ROUTE.
- 7.1.1.2 WESTONARIA MAIN TAXI RANK (DAVIES STREET) (Origin), LENASIA & BARA STATION MAIN TAXI RANK (TRADE ROUTE MALL) (Destination) GPWRDMGWTS0522(1000VO1001H300050403)FROM WESTONARIA DAVIES STREET RANK, LOAD, PROCEED INTO PRESIDENT STREET, PROCEED INTO VAN RIEBEECK STREET, PROCEED INTO NEPUTUNUS STREET, TURN RIGHT INTO R28, THEN LEFT INTO N12, PROCEED TO ZUURBEKOM GARAGE, DROP OFF AND LOAD, PROCEED INTO R558, LEADING TO LENASIA, PROCEED OVER THE RAILWAY CROSSING, PROCEED TO TRADE ROUTE MALL MAIN RANK, DROP OFF BACK, RETURN BACK TO N12 LEADING TO JOHANNESBURG, THEN TURN LEFT INTO OLD POTCHEFSTROOM ROAD, PROCEED TO PROTEA GARDEN MALL, DROP OFF, PROCEED TO MOROKA POLICE STATION, DROP OFF ALONG THE ROAD, PROCEED TO PINVILLE, DROP OFF ALONG THE ROAD , PROCEED TO BARAGWANATH TAXI RANK, DROP OFF AND LOAD. AND RETURN THE SAME ROUTE
- 7.1.1.2 WESTONARIA MAIN TAXI RANK (DAVIES STREET) (Origin), KLOOF MINE TAXI RANK (Destination) -GPWRDMGWTS0510(1000VO1001GX00050404)FROM WESTONARIA DAVIES STREET TAXI RANK, LOAD, TURN LEFT INTO PRESIDENT STYN STREET, TURN RIGHT INTO VAN RIEBEECK STREET, TURN RIGHT INTO JAN BLIGNAUT STREET, THEN TURN RIGHT INTO N12 LEADING TO POTCHEFSTROOM, THEN TURN LEFT INTO A PRIVATE ROAD, DROP OFF AND PICK UP, TURN LEFT INTO BURNSKLOOF DRIVE, DROP OFF NEXT TO TOTAL GARAGE, PROCEED AND TURN LEFT INTO WATERKLOOF STREET, PROCEED PASS FOURWAY STOP, TURN RIGHT INTO BLOMSKLOOF DRIVE, PROCEED AND DROP OFF, AND PICK UP AT SPAR, PROCEED AND TURN RIGHT INTO BLOMSKLOOF STREET, DROP OFF, PROCEED AND TURN LEFT INTO PROTEA AVENUE, DROP OFF, TURN BACK AT PINE STREET AND RETURN ALONG PROTEA AVENUE, TURN LEFT INTO GLENHARVIE ROAD, PROCEED PASS KLOOF MINE MAIN OFFICES, PROCEED AND TURN LEFT NO THE KLOOF OLD POST OFFICES, PROCEED AND TURN RIGHT INTO THE MINE MAIN GATE, PROCEED INTO THE MINE TAXI RANK, DROP OFF AND LOAD.RETURN THE SAME ROUTE
- 7.1.1.2 WESTONARIA MAIN TAXI RANK (EDWARD STREET) (Origin), COOKE 3 MINE TAXI RANK (Destination) -GPWRDMGWTS0527(1001GU1001HB10050405)FROM WESTONARIA EDWARD STREET MAIN TAXI RANK, LOAD, TURN RIGHT FORBES STREET, PROCEED AND TURN LEFT INTO VAN REEBIEK STREET, TURN LEFT INTO NEPTUNUS STREET, TURN RIGHT INTO R28, TURN LEFT INTO N12, PROCEED PASS SIMUNYE EXT 4, TURN

LEFT INTO COOK SECTION PRIVATE RD, PROCEED ACROSS RAILWAY LINE, PROCEED AND ENTER COOK 3 MINE TAXI RANK, DROP OFF AND LOAD. RETURN THE SAME ROUTE

- 7.1.1.3 WESTONARIA MAIN TAXI RANK (DAVIES STREET) (Origin), VENTERSPOST AND TOWNSHIP PICK UP POINT NEXT TO POST OFFICE (Destination) - GPWRDMGWTS0520(1001GU1001H100050406)FROM WESTONARIA FORBES RANK, LOAD, TURN LEFT INTO FORBES STREET, THEN LEFT INTO CONDRINGTON STREET, THEN RIGHT OVER THE RAILWAY CROSSING, PROCEED AND TURN LEFT INTO VANDERBIJL STREET, PROCEED STRAIGHT TO VENTERPOST MINE, DROP OFF AND LOAD, THEN PROCEED TO VENTERPOST TOWNSHIP, DROP OFF AND LOAD. AND RETURN THE SAME ROUTE.
- 7.1.1.3 WESTONARIA MAIN TAXI RANK (DAVIES STREET) (Origin), RANDFONTEIN STATION MAIN TAXI RANK (Destination) - GPWRDMGWTS0526(1001GT1001G110050407)FROM FORBES STREET TAXI RANK, LOAD, PROCEED INTO FORBES STREET, PROCEED INTO BOTHA STREET, PROCEED UP TO EDWARDS STREET, TURN RIGHT INTO R28, PROCEED TO PEZVALLEY ROAD, DROP OFF, PROCEED TO SEGAETSHO ROAD DROP OFF, PROCEED TO NGQONYELA STREET, DROP OFF, PROCEED TO FOUR-WAY STOP, DROP OFF, PROCEED TO MAIN REEF ROAD IN RANDFONTEIN, TURN LEFT INTO TWEEDE STREET, TURN RIGHT INTO VILLAGE STREET, DROP OFF, PROCEED TO SUTHERLAND STREET, TURN LEFT INTO RANDFONTEIN STATION TAXI RANK, DROP OFF AND LOAD AND RETURN THE SAME ROUTE.
- 7.1.1.3 BEKKERSDAL MAIN TAXI RANK KHOMO-EA-HLABA (Origin), LEEUDOORN MINE TAXI RANK (Destination) -GPWRDMGWTS0511(1001H51001GY00051613)FROM BEKKERSDAL MAIN TAXI RANK, LOAD, TURN RIGHT INTO KHOMO-EA-HLABA STREET, PROCEED TO R28 ROAD, TURN LEFT INTO R28, THEN TURN RIGHT INTO N12, LEADING TO POTCHEFSTROOM, THEN TURN LEFT INTO A PRIVATE ROAD, DROP OFF AND LOAD, PROCEED PASS GLENHARVIE, THEN TURN RIGHT INTO A PRIVATE ROAD LEADING TO LEEUDORN MINE TAXI RANK DROP OFF AND LOAD AND RETURN THE SAME ROUTE.
- 7.1.1.3 WESTONARIA MAIN TAXI RANK (DAVIES STREET) (Origin), LIBANON MINE TAXI RANK (Destination) -GPWRDMGWTS0514(1000VO1001GZ00051614)FROM WESTONARIA DAVIES STREET TAXI RANK, LOAD, TURN LEFT INTO PRESIDENT STYN STREET, TURN RIGHT INTO BOTHA STREET WHICH JOINS BRIDGES STREET, THEN PROCEED STRAIGHT TO LIBANON MINE TAXI RANK. DROP OFF AND LOAD. AND RETURN THE SAME ROUTE
- 7.1.1.3 WESTONARIA MAIN TAXI RANK (DAVIES STREET) (Origin), CARLETONVILLE MAIN TAXI RANK (Destination) -GPWRDMGWTS0528(1000VO10000M10051617)FROM DAVIES STREET TAXI RANK, LOAD, PROCEED INTO ALLEN STREET, TURN RIGHT INTO BOTHA STREET, TURN LEFT INTO LIBANON GOLD MINE PRIVATE ROAD, THEN TURN RIGHT INTO N12 (JOHANNESBURG-POTCHEFSTROOM ROAD), THEN TURN RIGHT INTO R501, PROCEED PASS COROBRICK, DROP OFF, PROCEED TO EAST-DRIEFONTEIN ROAD, DROP OFF, PROCEED TO WEST-DRIEFONTEIN ROAD, DROP OFF, PROCEED TO FOUR WAY STOP, TURN INTO AGNEW STREET, PROCEED OVER RAILWAY LINE INTO AGATE STREET,PROCEED PASS ANNAN ROAD, THEN TURN INTO ONYX AVENUE, THEN TURN LEFT INTO CARLETONVILLE TAXI RANK, DROP OFF AND LOAD. AND BACK SAME ROUTE.

3) 4557 NKOSANA STR, KHUTSONG, CARLTONVILLE,

2499 CARLETONVILLE LOCAL AND LONG

DISTANCE TAXI ASSOCIATION

Gazette Number: WR30 (18 Apr 2012)

5) 1 x 15 (Seating)

- 1) AOGPGP0110195 2) CJ TSHABALALA 5505225274086 2
- 4) not available New OL
- 6)
- 7.1.) Proposed List of Routes
- 7.1.1.) Minibus taxi-type service
- 7.1.1.1. CARLETONVILLE MAIN TAXI RANK (Origin), ELANDSRAND MINE TEMPORARY TAXI RANK (Destination) -GPWRDMCALLDTA0222(10000M1001IH00050844)FROM CARLTONVILLE MAIN TAXI RANK, LOAD TURN RIGHT INTO OSMIUM STREET, TURN LEFT INTO RADIUM STREET, TURN RIGHT INTO KAOLIN STREET, ENTER DOLLOMITE STREET, PROCEED UNTIL T-JUNX, TURN RIGHT INTO POSCHEFSTROOM ROAD, PROCEED UNTILL BLYFOR MINE, PROCEED UNTIL ELANDRAND MINE BOOM GATE, PROCEED AND ENTER THE ELANDSRAND MINE TAXI RANK, DROP OFF AND LOAD, AND RETURN BACK THE SAME ROUTE.
- 7.1.1.2. CARLETONVILLE MAIN TAXI RANK (Origin), WESTERN DEEP MINE SHAFT 2,3,9 MINES (Destination) -GPWRDMCALLDTA0203(10000M1001IG00050843)CARLETONVILLE MAIN TAXI RANK, LOAD, TURN LEFT INTO OSMIUM STREET, TURN RIGHT INTO ANNAN ROAD, PROCEED TO CALTON JONES, OFFLOAD AND LOAD, PROCEED 007, OFFLOAD AND LOAD,PROCEED TO R500 TO LESLEY WILLIAM, OFFLOAD AND PICK UP, TURN RIGHT INTO WESTERN DEPP LEVEL BOOM GATE, PROCEED TO MINE SHAFTS 2,3,9 TAXI RANK, DROP OFF AND LOAD, RETURN THE SAME USING ROUTE
- 7.1.1.3. KHUTSONG MAIN TAXI RANK (Origin), ELANDSRAND GOLD MINE TAXI RANK (Destination) -GPWRDMCALLDTA0223(1001)11001HC00050845)AFROM KHUTSONG TAXI RANK, LOAD, PROCEED STRAIGHT TO FOURWAY AND TURN LEFT INTO WONDERFONTEIN ROAD. AT THE T-JUNCTION, TURN RIGHT TO R500 ROAD, PROCEED OVER THE HIGH-WAY, PROCEED STRAIGHT TO ADA STREET, STRAIGHT TO CARBON STREET. AT THE ROBOT, TURN RIGHT TO ONYX DRIVE AND TURN LEFT INTO REDIUM STREET, AT T-JUNCTION, TURN RIGHT TO KAOLIN STREET, AT THE FOURWAY STOP TURN INTO DOLOMITE. PROCEED STRAIGHT TO T-JUNCTION, TURN RIGHT INTO POTCH & J-BURG ROAD, PROCEED AND TURN LEFT INTO BLYVOOR ROAD, PROCEED TO ELANDSRAND ROAD AND TURN LEFT TO ELANDSRAND GOLD MINE, DROP OFF AND LOAD, AND RETURN BACK SAME ROUTE TO KHUTSONG TAXI RANK.

1) AOGPGP0110195 2) BS MFENYANA 5808185961084 5	3) P O BOX 1739, CARLTONVILLE, CARLTONVILLE, 2500 CARLETONVILLE LOCAL AND LONG DISTANCE TAXI ASSOCIATION
4) not available New OL	5) 1 x 15 (Seating)
6)	Gazette Number: WR30 (18 Apr 2012)
7.1.) Proposed List of Routes	

7.1.1.) Minibus taxi-type service

- 7.1.1.1. KHUTSONG MAIN TAXI RANK (Origin), ELANDSRAND GOLD MINE TAXI RANK (Destination) -GPWRDMCALLDTA0223(1001II1001HC00050845)AFROM KHUTSONG TAXI RANK, LOAD, PROCEED STRAIGHT TO FOURWAY AND TURN LEFT INTO WONDERFONTEIN ROAD. AT THE T-JUNCTION, TURN RIGHT TO R500 ROAD, PROCEED OVER THE HIGH-WAY, PROCEED STRAIGHT TO ADA STREET, STRAIGHT TO CARBON STREET. AT THE ROBOT, TURN RIGHT TO ONYX DRIVE AND TURN LEFT INTO REDIUM STREET, AT T-JUNCTION, TURN RIGHT TO KAOLIN STREET, AT THE FOURWAY STOP TURN INTO DOLOMITE. PROCEED STRAIGHT TO T-JUNCTION, TURN RIGHT INTO POTCH & J-BURG ROAD, PROCEED AND TURN LEFT INTO BLYVOOR ROAD, PROCEED TO ELANDSRAND ROAD AND TURN LEFT TO ELANDSRAND GOLD MINE, DROP OFF AND LOAD, AND RETURN BACK SAME ROUTE TO KHUTSONG TAXI RANK.
- 7.1.1.2. CARLETONVILLE MAIN TAXI RANK (Origin), WESTERN DEEP MINE SHAFT 2,3,9 MINES (Destination) -GPWRDMCALLDTA0203(10000M1001IG00050843)CARLETONVILLE MAIN TAXI RANK, LOAD, TURN LEFT INTO OSMIUM STREET, TURN RIGHT INTO ANNAN ROAD, PROCEED TO CALTON JONES, OFFLOAD AND LOAD, PROCEED 007, OFFLOAD AND LOAD,PROCEED TO R500 TO LESLEY WILLIAM, OFFLOAD AND PICK UP, TURN RIGHT INTO WESTERN DEPP LEVEL BOOM GATE, PROCEED TO MINE SHAFTS 2,3,9 TAXI RANK, DROP OFF AND LOAD, RETURN THE SAME USING ROUTE
- 7.1.1.3. CARLETONVILLE MAIN TAXI RANK (Origin), ELANDSRAND MINE TEMPORARY TAXI RANK (Destination) -GPWRDMCALLDTA0222(10000M1001IH00050844)FROM CARLTONVILLE MAIN TAXI RANK, LOAD TURN RIGHT INTO OSMIUM STREET, TURN LEFT INTO RADIUM STREET, TURN RIGHT INTO KAOLIN STREET, ENTER DOLLOMITE STREET, PROCEED UNTIL T-JUNX, TURN RIGHT INTO POSCHEFSTROOM ROAD, PROCEED UNTILL BLYFOR MINE, PROCEED UNTIL ELANDRAND MINE BOOM GATE, PROCEED AND ENTER THE ELANDSRAND

MINE TAXI RANK, DROP OFF AND LOAD, AND RETURN BACK THE SAME ROUTE.

1) AOGPGP0110199 6	5 2) TJ HEBE 6110025850083		NG, CARLTONVILLE, 2499 LE LOCAL AND LONG DISTANCE TION
not available	New OL	5) 1 x 15 (Seating)	
6)		Gazette Number:	WR30 (18 Apr 2012)
7.1.) Proposed List of	of Routes		
7.1.1.) Minibus taxi-	type service		
GPWRDMC INTO OSMI DOLLOMIT BLYFOR M	IVILLE MAIN TAXI RANK (Origin), ELANDS CALLDTA0222(10000M1001IH00050844)FR UM STREET, TURN LEFT INTO RADIUM S E STREET, PROCEED UNTIL T-JUNX, TU INE, PROCEED UNTIL ELANDRAND MINE RANK, DROP OFF AND LOAD, AND RETU	COM CARLTONVILL STREET, TURN RIG RN RIGHT INTO PO BOOM GATE, PRC	E MAIN TAXI RANK, LOAD TURN RIGHT HT INTO KAOLIN STREET, ENTER SCHEFSTROOM ROAD, PROCEED UNTILL ICEED AND ENTER THE ELANDSRAND
GPWRDMC TO FOURW ROAD, PRC STREET. A T-JUNCTIO STRAIGHT BLYVOOR	G MAIN TAXI RANK (Origin), ELANDSRANI CALLDTA0223(100111001HC00050845)AFF /AY AND TURN LEFT INTO WONDERFON DCEED OVER THE HIGH-WAY, PROCEED T THE ROBOT, TURN RIGHT TO ONYX DI IN, TURN RIGHT TO KAOLIN STREET, AT TO T-JUNCTION, TURN RIGHT INTO POT ROAD, PROCEED TO ELANDSRAND ROA OAD, AND RETURN BACK SAME ROUTE	Rom Khutsong T. Tein Road. At th Straight to Ad/ Rive and turn le The Fourway St The J-Burg Roa J And turn left	AXI RANK, LOAD, PROCEED STRAIGHT E T-JUNCTION, TURN RIGHT TO R500 A STREET, STRAIGHT TO CARBON FT INTO REDIUM STREET, AT OP TURN INTO DOLOMITE. PROCEED D, PROCEED AND TURN LEFT INTO TO ELANDSRAND GOLD MINE, DROP
GPWRDMC OSMIUM S PROCEED	IVILLE MAIN TAXI RANK (Origin), WESTEF ALLDTA0203(10000M1001IG00050843)CA TREET, TURN RIGHT INTO ANNAN ROAD 007, OFFLOAD AND LOAD,PROCEED TO O WESTERN DEPP LEVEL BOOM GATE, I	RLETONVILLE MAI , PROCEED TO CA R500 TO LESLEY V	N TAXI RANK, LÒAD, TURN LEFT INTO LTON JONES, OFFLOAD AND LOAD, VILLIAM, OFFLOAD AND PICK UP, TURN

1) AOGPGP0110195 2) T LESESA 8009115751086 9	3) 3-42 AVENUE, BLYVOORUITSIG, CARLTONVILLE, 14 CARLETONVILLE LOCAL AND LONG DISTANCE TAXI ASSOCIATION
4) not available New OL	5) 1 x 15 (Seating)
6)	Gazette Number: WR30 (18 Apr 2012)
7.1.) Proposed List of Routes	

7.1.1.) Minibus taxi-type service

AND LOAD, RETURN THE SAME USING ROUTE

- 7.1.1.1. CARLETONVILLE MAIN TAXI RANK (Origin), WESTERN DEEP MINE SHAFT 2,3,9 MINES (Destination) -GPWRDMCALLDTA0203(10000M1001IG00050843)CARLETONVILLE MAIN TAXI RANK, LOAD, TURN LEFT INTO OSMIUM STREET, TURN RIGHT INTO ANNAN ROAD, PROCEED TO CALTON JONES, OFFLOAD AND LOAD, PROCEED 007, OFFLOAD AND LOAD,PROCEED TO R500 TO LESLEY WILLIAM, OFFLOAD AND PICK UP, TURN RIGHT INTO WESTERN DEPP LEVEL BOOM GATE, PROCEED TO MINE SHAFTS 2,3,9 TAXI RANK, DROP OFF AND LOAD, RETURN THE SAME USING ROUTE
- 7.1.1.2. CARLETONVILLE MAIN TAXI RANK (Origin), ELANDSRAND MINE TEMPORARY TAXI RANK (Destination) -GPWRDMCALLDTA0222(10000M1001IH00050844)FROM CARLTONVILLE MAIN TAXI RANK, LOAD TURN RIGHT INTO OSMIUM STREET, TURN LEFT INTO RADIUM STREET, TURN RIGHT INTO KAOLIN STREET, ENTER DOLLOMITE STREET, PROCEED UNTIL T-JUNX, TURN RIGHT INTO POSCHEFSTROOM ROAD, PROCEED UNTILL BLYFOR MINE, PROCEED UNTIL ELANDRAND MINE BOOM GATE, PROCEED AND ENTER THE ELANDSRAND MINE TAXI RANK, DROP OFF AND LOAD, AND RETURN BACK THE SAME ROUTE.
- 7.1.1.3. KHUTSONG MAIN TAXI RANK (Origin), ELANDSRAND GOLD MINE TAXI RANK (Destination) -GPWRDMCALLDTA0223(1001II1001HC00050845)AFROM KHUTSONG TAXI RANK, LOAD, PROCEED STRAIGHT TO FOURWAY AND TURN LEFT INTO WONDERFONTEIN ROAD. AT THE T-JUNCTION, TURN RIGHT TO R500 ROAD, PROCEED OVER THE HIGH-WAY, PROCEED STRAIGHT TO ADA STREET, STRAIGHT TO CARBON STREET. AT THE ROBOT, TURN RIGHT TO ONYX DRIVE AND TURN LEFT INTO REDIUM STREET, AT

T-JUNCTION, TURN RIGHT TO KAOLIN STREET, AT THE FOURWAY STOP TURN INTO DOLOMITE. PROCEED STRAIGHT TO T-JUNCTION, TURN RIGHT INTO POTCH & J-BURG ROAD, PROCEED AND TURN LEFT INTO BLYVOOR ROAD, PROCEED TO ELANDSRAND ROAD AND TURN LEFT TO ELANDSRAND GOLD MINE, DROP OFF AND LOAD, AND RETURN BACK SAME ROUTE TO KHUTSONG TAXI RANK.

1) AOGPGP0110196 2) T.M KHANTSI 7110205943087
03) 114 PHOLANI STREET, LETSATSING VILLAGE,
CARLTONVILLE, 2499 CARLETONVILLE LOCAL AND
LONG DISTANCE TAXI ASSOCIATION4) not availableNew OL5) 1 x 15 (Seating)6)Gazette Number:WR30 (18 Apr 2012)

7.1.) Proposed List of Routes

- 7.1.1.) Minibus taxi-type service
- 7.1.1.1 KHUTSONG MAIN TAXI RANK (Origin), ELANDSRAND GOLD MINE TAXI RANK (Destination) -GPWRDMCALLDTA0223(1001II1001HC00050845)AFROM KHUTSONG TAXI RANK, LOAD, PROCEED STRAIGHT TO FOURWAY AND TURN LEFT INTO WONDERFONTEIN ROAD. AT THE T-JUNCTION, TURN RIGHT TO R500 ROAD, PROCEED OVER THE HIGH-WAY, PROCEED STRAIGHT TO ADA STREET, STRAIGHT TO CARBON STREET. AT THE ROBOT, TURN RIGHT TO ONYX DRIVE AND TURN LEFT INTO REDIUM STREET, AT T-JUNCTION, TURN RIGHT TO KAOLIN STREET, AT THE FOURWAY STOP TURN INTO DOLOMITE. PROCEED STRAIGHT TO T-JUNCTION, TURN RIGHT INTO POTCH & J-BURG ROAD, PROCEED AND TURN LEFT INTO BLYVOOR ROAD, PROCEED TO ELANDSRAND ROAD AND TURN LEFT TO ELANDSRAND GOLD MINE, DROP OFF AND LOAD, AND RETURN BACK SAME ROUTE TO KHUTSONG TAXI RANK.
- 7.1.1.2. CARLETONVILLE MAIN TAXI RANK (Origin), ELANDSRAND MINE TEMPORARY TAXI RANK (Destination) -GPWRDMCALLDTA0222(10000M1001IH00050844)FROM CARLTONVILLE MAIN TAXI RANK, LOAD TURN RIGHT INTO OSMIUM STREET, TURN LEFT INTO RADIUM STREET, TURN RIGHT INTO KAOLIN STREET, ENTER DOLLOMITE STREET, PROCEED UNTIL T-JUNX, TURN RIGHT INTO POSCHEFSTROOM ROAD, PROCEED UNTILL BLYFOR MINE, PROCEED UNTIL ELANDRAND MINE BOOM GATE, PROCEED AND ENTER THE ELANDSRAND MINE TAXI RANK, DROP OFF AND LOAD, AND RETURN BACK THE SAME ROUTE.
- 7.1.1.3. CARLETONVILLE MAIN TAXI RANK (Origin), WESTERN DEEP MINE SHAFT 2,3,9 MINES (Destination) -GPWRDMCALLDTA0203(10000M1001IG00050843)CARLETONVILLE MAIN TAXI RANK, LOAD, TURN LEFT INTO OSMIUM STREET, TURN RIGHT INTO ANNAN ROAD, PROCEED TO CALTON JONES, OFFLOAD AND LOAD, PROCEED 007, OFFLOAD AND LOAD,PROCEED TO R500 TO LESLEY WILLIAM, OFFLOAD AND PICK UP, TURN RIGHT INTO WESTERN DEPP LEVEL BOOM GATE, PROCEED TO MINE SHAFTS 2,3,9 TAXI RANK, DROP OFF AND LOAD, RETURN THE SAME USING ROUTE

3) 8 KLOOF STR, BLYVOORUITSIG, CARLTONVILLE.

2499 CARLETONVILLE LOCAL AND LONG

DISTANCE TAXI ASSOCIATION

Gazette Number: WR30 (18 Apr 2012)

5) 1 x 15 (Seating)

- 1) AOGPGP0110196 2) PN TSUSI 6403215668088 8
- 4) not available New OL
- 6)
- 7.1.) Proposed List of Routes
- 7.1.1.) Minibus taxi-type service
- 7.1.1.1. CARLETONVILLE MAIN TAXI RANK (Origin), WESTERN DEEP MINE SHAFT 2,3,9 MINES (Destination) -GPWRDMCALLDTA0203(10000M1001IG00050843)CARLETONVILLE MAIN TAXI RANK, LOAD, TURN LEFT INTO OSMIUM STREET, TURN RIGHT INTO ANNAN ROAD, PROCEED TO CALTON JONES, OFFLOAD AND LOAD, PROCEED 007, OFFLOAD AND LOAD,PROCEED TO R500 TO LESLEY WILLIAM, OFFLOAD AND PICK UP, TURN RIGHT INTO WESTERN DEPP LEVEL BOOM GATE, PROCEED TO MINE SHAFTS 2,3,9 TAXI RANK, DROP OFF AND LOAD, RETURN THE SAME USING ROUTE
- 7.1.1.2. CARLETONVILLE MAIN TAXI RANK (Origin), ELANDSRAND MINE TEMPORARY TAXI RANK (Destination) -GPWRDMCALLDTA0222(10000M1001IH00050844)FROM CARLTONVILLE MAIN TAXI RANK, LOAD TURN RIGHT INTO OSMIUM STREET, TURN LEFT INTO RADIUM STREET, TURN RIGHT INTO KAOLIN STREET, ENTER DOLLOMITE STREET, PROCEED UNTIL T-JUNX, TURN RIGHT INTO POSCHEFSTROOM ROAD, PROCEED UNTILL BLYFOR MINE, PROCEED UNTIL ELANDRAND MINE BOOM GATE, PROCEED AND ENTER THE ELANDSRAND MINE TAXI RANK, DROP OFF AND LOAD, AND RETURN BACK THE SAME ROUTE.
- 7.1.1.3. KHUTSONG MAIN TAXI RANK (Origin), ELANDSRAND GOLD MINE TAXI RANK (Destination) -

GPWRDMCALLDTA0223(1001II1001HC00050845)AFROM KHUTSONG TAXI RANK, LOAD, PROCEED STRAIGHT TO FOURWAY AND TURN LEFT INTO WONDERFONTEIN ROAD. AT THE T-JUNCTION, TURN RIGHT TO R500 ROAD, PROCEED OVER THE HIGH-WAY, PROCEED STRAIGHT TO ADA STREET, STRAIGHT TO CARBON STREET. AT THE ROBOT, TURN RIGHT TO ONYX DRIVE AND TURN LEFT INTO REDIUM STREET, AT T-JUNCTION, TURN RIGHT TO KAOLIN STREET, AT THE FOURWAY STOP TURN INTO DOLOMITE. PROCEED STRAIGHT TO T-JUNCTION, TURN RIGHT INTO POTCH & J-BURG ROAD, PROCEED AND TURN LEFT INTO BLYVOOR ROAD, PROCEED TO ELANDSRAND ROAD AND TURN LEFT TO ELANDSRAND GOLD MINE, DROP OFF AND LOAD, AND RETURN BACK SAME ROUTE TO KHUTSONG TAXI RANK.

1

1) AOGPGP0110187 2) PM MNGOMEZULU 5810105617085

4) not available New OL

6)

3) 12 STATICE STREET, WEDELA, CARLTONVILLE, 2499 WEDELA TAXI ASSOCIATION

- 5) 1 x 14 (Seating)
 - Gazette Number: WR30 (18 Apr 2012)

- 7.1.) Proposed List of Routes
- 7.1.1.) Minibus taxi-type service
- 7.1.1.1. ELANDSRAND GOLD MINE TAXI RANK (Origin), FOCHVILLE MAIN TAXI RANK (Destination) -GPWRDMWETA1913(1001HC1001HD00050429)FROM ELANDSRAND D MINE TAXI RANK, PROCEED AND TURN LEFT INTO BLYVOOR ROAD, PROCEED AND TURN LEFT INTO N12, TURN RIGHT INTO ELANDSFONTEIN/FOCHVILLE ROAD, PROCEED AND TURN RIGHT INTO KOKOSI TOWNSHIP, TURN LEFT INTO BEN SHIBURU STREET, PROCEED INTO KOKOSI TAXI RANK, DROP OFF AND LOAD, RETURN BACK INTO ELANDSFONTEIN/FOCHVILLE ROAD, PROCEED TO ZENEX GARAGE DROP OFF AND LOAD, TURN RIGHT INTO STEYN STREET, TURN LEFT INTO SKOOL STREET, PROCEED INTO FOCHVILLE MAIN TAXI RANK, DROP OFF AND LOAD AND BACK THE SAME ROUTE.
- 7.1.1.2. ELANDSRAND GOLD MINE TAXI RANK (Origin), CARLETONVILLE MAIN TAXI RANK (Destination) -GPWRDMWETA1903(1001HC10000M00050431)FROM ELANDSRAND TAXI RANK, LOAD, PROCEED AND TURN RIGHT INTO BLYVOOR ROAD, DROP OFF AND LOAD AT BLYVOOR SPAR, PROCEED TO NEW VILLAGE, DROP OFF AND LOAD, PROCEED AND PASS BLYVOOR LAERSKOOL AND POST OFFICE, TURN RIGHT INTO R501 TURN LEFT INTO DOLOMITE STREET, TURN RIGHT INTO KAOLIN STREET, TURN LEFT AT OLD OK STORE, TURN RIGHT INTO ONYX DRIVE, PROCEED AND TURN RIGHT INTO CARLTONVILLE MAIN TAXI RANK, DROP OFF AND LOAD AND BACK THE SAME ROUTE.
- 7.1.1.3. WEDELA MAIN TAXI RANK (Origin), CARLETONVILLE MAIN TAXI RANK (Destination) -GPWRDMWETA1902(10000B10000M00050432)FROM WEDELA MAIN TAXI RANK, LOAD PROCEED TO ELANDSRAND, TURN RIGHT INTO BLYVOOR ROAD, DROP OFF AND LOAD, PROCEED PASS BLYVOOR MINES, TURN RIGHT INTO R501 TURN LEFT INTO DOLOMITE STREET, TURN RIGHT INTO KAOLIN STREET, TURN LEFT AT OLD OK STORE, TURN RIGHT INTO ONYX DRIVE, TURN RIGHT INTO CARLTONVILLE MAIN TAXI RANK, DROP OFF AND LOAD AND BACK THE SAME ROUTE
- 7.1.1.4. WEDELA MAIN TAXI RANK (Origin), FOCHVILLE MAIN TAXI RANK (Destination) -GPWRDMWETA1912(10000B1001HD00050433)FROM WEDELA MAIN TAXI RANK, LOAD, PROCEED PASS EXT-3, PROCEED AND TURN LEFT INTO BLYVOOR ROAD, TURN LEFT INTO N12, PROCEED AND TURN RIGHT INTO ELANDSFONTEIN, FOCHVILLE ROAD, PROCEED AND TURN RIGHT INTO KOKOSI TOWNSHIP, TURN LEFT INTO BEN SHIBURU STREET AND PROCEED TO KOKOSI TAXI RANK, DROP OFF, TURN BACK INTO ELANDSFONTEIN AND FOCHVILLE ROAD, PROCEED TO ZENEX GARAGE, DROP OFF AND LOAD, TURN RIGHT INTO STEYN STREET, TURN LEFT INTO SKOOL STREET, PROCEED INTO FOCHVILLE MAIN TAXI RANK, DROP OFF AND LOAD.RETURN THE SAME ROUTE.
- 7.1.1.5. WEDELA MAIN TAXI RANK (Origin), WESTERN DEEP LEVEL MINE TAXI RANK (Destination) -GPWRDMWETA1904(10000B1001HE00050435)FROM WEDELA MAIN TAXI RANK, LOAD, PROCEED TO WESTERN DEEP LEVELS; MPONENG MINE AND SAVUKA MINE, DROP OFF AND LOAD, PROCEED TO EKHAYELIHLE SETTLEMENT, DROP OFF AND LOAD, PROCEED TO TAUTONA MINE DROP OFF AND LOAD.RETURN THE SAME ROUTE.

1) AOGPGP0110187 2) PM MNGOMEZULU 5810105617085 2	3) 12 STATICE STREET, WEDELA, CARLTONVILLE, 2499 WEDELA TAXI ASSOCIATION
4) not available New OL	5) 1 x 14 (Seating)
6)	Gazette Number: WR30 (18 Apr 2012)

7.1.) Proposed List of Routes

- 7.1.1.) Minibus taxi-type service
- 7.1.1.1. WEDELA MAIN TAXI RANK (Origin), WESTERN DEEP LEVEL MINE TAXI RANK (Destination) -GPWRDMWETA1904(10000B1001HE00050435)FROM WEDELA MAIN TAXI RANK, LOAD, PROCEED TO WESTERN DEEP LEVELS; MPONENG MINE AND SAVUKA MINE, DROP OFF AND LOAD, PROCEED TO EKHAYELIHLE SETTLEMENT, DROP OFF AND LOAD, PROCEED TO TAUTONA MINE DROP OFF AND LOAD.RETURN THE SAME ROUTE.
- 7.1.1.2. WEDELA MAIN TAXI RANK (Origin), FOCHVILLE MAIN TAXI RANK (Destination) -GPWRDMWETA1912(10000B1001HD00050433)FROM WEDELA MAIN TAXI RANK, LOAD, PROCEED PASS EXT-3, PROCEED AND TURN LEFT INTO BLYVOOR ROAD, TURN LEFT INTO N12, PROCEED AND TURN RIGHT INTO ELANDSFONTEIN, FOCHVILLE ROAD, PROCEED AND TURN RIGHT INTO KOKOSI TOWNSHIP, TURN LEFT INTO BEN SHIBURU STREET AND PROCEED TO KOKOSI TAXI RANK, DROP OFF, TURN BACK INTO ELANDSFONTEIN

AND FOCHVILLE ROAD, PROCEED TO ZENEX GARAGE, DROP OFF AND LOAD, TURN RIGHT INTO STEYN STREET, TURN LEFT INTO SKOOL STREET, PROCEED INTO FOCHVILLE MAIN TAXI RANK, DROP OFF AND LOAD.RETURN THE SAME ROUTE.

- 7.1.1.3. WEDELA MAIN TAXI RANK (Origin), CARLETONVILLE MAIN TAXI RANK (Destination) -GPWRDMWETA1902(10000B10000M00050432)FROM WEDELA MAIN TAXI RANK, LOAD PROCEED TO ELANDSRAND, TURN RIGHT INTO BLYVOOR ROAD, DROP OFF AND LOAD, PROCEED PASS BLYVOOR MINES, TURN RIGHT INTO R501 TURN LEFT INTO DOLOMITE STREET, TURN RIGHT INTO KAOLIN STREET, TURN LEFT AT OLD OK STORE, TURN RIGHT INTO ONYX DRIVE, TURN RIGHT INTO CARLTONVILLE MAIN TAXI RANK, DROP OFF AND LOAD AND BACK THE SAME ROUTE
- 7.1.1.4. ELANDSRAND GOLD MINE TAXI RANK (Origin), CARLETONVILLE MAIN TAXI RANK (Destination) -GPWRDMWETA1903(1001HC10000M00050431)FROM ELANDSRAND TAXI RANK, LOAD, PROCEED AND TURN RIGHT INTO BLYVOOR ROAD, DROP OFF AND LOAD AT BLYVOOR SPAR, PROCEED TO NEW VILLAGE, DROP OFF AND LOAD, PROCEED AND PASS BLYVOOR LAERSKOOL AND POST OFFICE, TURN RIGHT INTO R501 TURN LEFT INTO DOLOMITE STREET, TURN RIGHT INTO KAOLIN STREET, TURN LEFT AT OLD OK STORE, TURN RIGHT INTO ONYX DRIVE, PROCEED AND TURN RIGHT INTO CARLTONVILLE MAIN TAXI RANK, DROP OFF AND LOAD AND BACK THE SAME ROUTE.

7.1.1.5. ELANDSRAND GOLD MINE TAXI RANK (Origin), FOCHVILLE MAIN TAXI RANK (Destination) -GPWRDMWETA1913(1001HC1001HD00050429)FROM ELANDSRAND D MINE TAXI RANK, PROCEED AND TURN LEFT INTO BLYVOOR ROAD, PROCEED AND TURN LEFT INTO N12, TURN RIGHT INTO ELANDSFONTEIN/FOCHVILLE ROAD, PROCEED AND TURN RIGHT INTO KOKOSI TOWNSHIP, TURN LEFT INTO BEN SHIBURU STREET, PROCEED INTO KOKOSI TAXI RANK, DROP OFF AND LOAD, RETURN BACK INTO ELANDSFONTEIN/FOCHVILLE ROAD, PROCEED TO ZENEX GARAGE DROP OFF AND LOAD, TURN RIGHT INTO STEYN STREET, TURN LEFT INTO SKOOL STREET, PROCEED INTO FOCHVILLE MAIN TAXI RANK, DROP OFF AND LOAD AND BACK THE SAME ROUTE.

1) AOGPGP0110187 2) PM MNGOMEZULU 581010561708	5 3) 12 STATICE STREET, WEDELA, CARLTONVILLE,
3	2499 WEDELA TAXI ASSOCIATION
4) not available New OL6)	5) 1 x 14 (Seating) Gazette Number: WR30 (18 Apr 2012)

7.1.) Proposed List of Routes

7.1.1.) Minibus taxi-type service

- 7.1.1.1. ELANDSRAND GOLD MINE TAXI RANK (Origin), FOCHVILLE MAIN TAXI RANK (Destination) -GPWRDMWETA1913(1001HC1001HD00050429)FROM ELANDSRAND D MINE TAXI RANK, PROCEED AND TURN LEFT INTO BLYVOOR ROAD, PROCEED AND TURN LEFT INTO N12, TURN RIGHT INTO ELANDSFONTEIN/FOCHVILLE ROAD, PROCEED AND TURN RIGHT INTO KOKOSI TOWNSHIP, TURN LEFT INTO BEN SHIBURU STREET, PROCEED INTO KOKOSI TAXI RANK, DROP OFF AND LOAD, RETURN BACK INTO ELANDSFONTEIN/FOCHVILLE ROAD, PROCEED TO ZENEX GARAGE DROP OFF AND LOAD, TURN RIGHT INTO STEYN STREET, TURN LEFT INTO SKOOL STREET, PROCEED INTO FOCHVILLE MAIN TAXI RANK, DROP OFF AND LOAD AND BACK THE SAME ROUTE.
- 7.1.1.2. ELANDSRAND GOLD MINE TAXI RANK (Origin), CARLETONVILLE MAIN TAXI RANK (Destination) -GPWRDMWETA1903(1001HC10000M00050431)FROM ELANDSRAND TAXI RANK, LOAD, PROCEED AND TURN RIGHT INTO BLYVOOR ROAD, DROP OFF AND LOAD AT BLYVOOR SPAR, PROCEED TO NEW VILLAGE, DROP OFF AND LOAD, PROCEED AND PASS BLYVOOR LAERSKOOL AND POST OFFICE, TURN RIGHT INTO R501 TURN LEFT INTO DOLOMITE STREET, TURN RIGHT INTO KAOLIN STREET, TURN LEFT AT OLD OK STORE, TURN RIGHT INTO ONYX DRIVE, PROCEED AND TURN RIGHT INTO CARLTONVILLE MAIN TAXI RANK, DROP OFF AND LOAD AND BACK THE SAME ROUTE.
- 7.1.1.3. WEDELA MAIN TAXI RANK (Origin), CARLETONVILLE MAIN TAXI RANK (Destination) -GPWRDMWETA1902(10000B10000M00050432)FROM WEDELA MAIN TAXI RANK, LOAD PROCEED TO ELANDSRAND, TURN RIGHT INTO BLYVOOR ROAD, DROP OFF AND LOAD, PROCEED PASS BLYVOOR MINES, TURN RIGHT INTO R501 TURN LEFT INTO DOLOMITE STREET, TURN RIGHT INTO KAOLIN STREET, TURN LEFT AT OLD OK STORE, TURN RIGHT INTO ONYX DRIVE, TURN RIGHT INTO CARLTONVILLE MAIN TAXI RANK, DROP OFF AND LOAD AND BACK THE SAME ROUTE
- 7.1.1.4. WEDELA MAIN TAXI RANK (Origin), FOCHVILLE MAIN TAXI RANK (Destination) -GPWRDMWETA1912(10000B1001HD00050433)FROM WEDELA MAIN TAXI RANK, LOAD, PROCEED PASS EXT-3, PROCEED AND TURN LEFT INTO BLYVOOR ROAD, TURN LEFT INTO N12, PROCEED AND TURN RIGHT INTO ELANDSFONTEIN, FOCHVILLE ROAD, PROCEED AND TURN RIGHT INTO KOKOSI TOWNSHIP, TURN LEFT INTO BEN SHIBURU STREET AND PROCEED TO KOKOSI TAXI RANK, DROP OFF, TURN BACK INTO ELANDSFONTEIN AND FOCHVILLE ROAD, PROCEED TO ZENEX GARAGE, DROP OFF AND LOAD, TURN RIGHT INTO STEYN STREET, TURN LEFT INTO SKOOL STREET, PROCEED INTO FOCHVILLE MAIN TAXI RANK, DROP OFF AND LOAD.RETURN THE SAME ROUTE.

7.1.1.5. WEDELA MAIN TAXI RANK (Origin), WESTERN DEEP LEVEL MINE TAXI RANK (Destination) -GPWRDMWETA1904(10000B1001HE00050435)FROM WEDELA MAIN TAXI RANK, LOAD, PROCEED TO WESTERN DEEP LEVELS; MPONENG MINE AND SAVUKA MINE, DROP OFF AND LOAD, PROCEED TO EKHAYELIHLE SETTLEMENT, DROP OFF AND LOAD, PROCEED TO TAUTONA MINE DROP OFF AND LOAD.RETURN THE SAME ROUTE.

4 4) not available No	PM MNGOMEZULU 5810105617085 ew OL	2499 WEDELA 5) 1 x 14 (Seating)	
6)		Gazette Number:	WR30 (18 Apr 2012)
7 () Dramagad List of D			

7.1.) Proposed List of Routes

7.1.1.) Minibus taxi-type service

- 7.1.1.1. WEDELA MAIN TAXI RANK (Origin), WESTERN DEEP LEVEL MINE TAXI RANK (Destination) -GPWRDMWETA1904(10000B1001HE00050435)FROM WEDELA MAIN TAXI RANK, LOAD, PROCEED TO WESTERN DEEP LEVELS; MPONENG MINE AND SAVUKA MINE, DROP OFF AND LOAD, PROCEED TO EKHAYELIHLE SETTLEMENT, DROP OFF AND LOAD, PROCEED TO TAUTONA MINE DROP OFF AND LOAD.RETURN THE SAME ROUTE.
- 7.1.1.2. WEDELA MAIN TAXI RANK (Origin), FOCHVILLE MAIN TAXI RANK (Destination) -GPWRDMWETA1912(10000B1001HD00050433)FROM WEDELA MAIN TAXI RANK, LOAD, PROCEED PASS EXT-3, PROCEED AND TURN LEFT INTO BLYVOOR ROAD, TURN LEFT INTO N12, PROCEED AND TURN RIGHT INTO ELANDSFONTEIN, FOCHVILLE ROAD, PROCEED AND TURN RIGHT INTO KOKOSI TOWNSHIP, TURN LEFT INTO BEN SHIBURU STREET AND PROCEED TO KOKOSI TAXI RANK, DROP OFF, TURN BACK INTO ELANDSFONTEIN AND FOCHVILLE ROAD, PROCEED TO ZENEX GARAGE, DROP OFF AND LOAD, TURN RIGHT INTO STEYN STREET, TURN LEFT INTO SKOOL STREET, PROCEED INTO FOCHVILLE MAIN TAXI RANK, DROP OFF AND LOAD.RETURN THE SAME ROUTE.
- 7.1.1.3. WEDELA MAIN TAXI RANK (Origin), CARLETONVILLE MAIN TAXI RANK (Destination) -GPWRDMWETA1902(10000B10000M00050432)FROM WEDELA MAIN TAXI RANK, LOAD PROCEED TO ELANDSRAND, TURN RIGHT INTO BLYVOOR ROAD, DROP OFF AND LOAD, PROCEED PASS BLYVOOR MINES, TURN RIGHT INTO R501 TURN LEFT INTO DOLOMITE STREET, TURN RIGHT INTO KAOLIN STREET, TURN LEFT AT OLD OK STORE, TURN RIGHT INTO ONYX DRIVE, TURN RIGHT INTO CARLTONVILLE MAIN TAXI RANK, DROP OFF AND LOAD AND BACK THE SAME ROUTE
- 7.1.1.4. ELANDSRAND GOLD MINE TAXI RANK (Origin), CARLETONVILLE MAIN TAXI RANK (Destination) -GPWRDMWETA1903(1001HC10000M00050431)FROM ELANDSRAND TAXI RANK, LOAD, PROCEED AND TURN RIGHT INTO BLYVOOR ROAD, DROP OFF AND LOAD AT BLYVOOR SPAR, PROCEED TO NEW VILLAGE, DROP OFF AND LOAD, PROCEED AND PASS BLYVOOR LAERSKOOL AND POST OFFICE, TURN RIGHT INTO R501 TURN LEFT INTO DOLOMITE STREET, TURN RIGHT INTO KAOLIN STREET, TURN LEFT AT OLD OK STORE, TURN RIGHT INTO ONYX DRIVE, PROCEED AND TURN RIGHT INTO CARLTONVILLE MAIN TAXI RANK, DROP OFF AND LOAD AND BACK THE SAME ROUTE.
- 7.1.1.5. ELANDSRAND GOLD MINE TAXI RANK (Origin), FOCHVILLE MAIN TAXI RANK (Destination) -GPWRDMWETA1913(1001HC1001HD00050429)FROM ELANDSRAND D MINE TAXI RANK, PROCEED AND TURN LEFT INTO BLYVOOR ROAD, PROCEED AND TURN LEFT INTO N12, TURN RIGHT INTO ELANDSFONTEIN/FOCHVILLE ROAD, PROCEED AND TURN RIGHT INTO KOKOSI TOWNSHIP, TURN LEFT INTO BEN SHIBURU STREET, PROCEED INTO KOKOSI TAXI RANK, DROP OFF AND LOAD, RETURN BACK INTO ELANDSFONTEIN/FOCHVILLE ROAD, PROCEED TAXI RANK, DROP OFF AND LOAD, TURN RIGHT INTO STEYN STREET, TURN LEFT INTO SKOOL STREET, PROCEED INTO FOCHVILLE MAIN TAXI RANK, DROP OFF AND LOAD AND BACK THE SAME ROUTE.

 1) AOGPGP0110187 2) V VHUROMU 7509245868081 7	3) 4651 MANDELA STR, WEDELA EXT 3, CARLTONVILLE, 2499 WEDELA TAXI ASSOCIATION
4) not available New OL	5) 1 x 14 (Seating)
6)	Gazette Number: WR30 (18 Apr 2012)
7.1.) Proposed List of Routes	

7.1.1.) Minibus taxi-type service

7.1.1.1. ELANDSRAND GOLD MINE TAXI RANK (Origin), FOCHVILLE MAIN TAXI RANK (Destination) -GPWRDMWETA1913(1001HC1001HD00050429)FROM ELANDSRAND D MINE TAXI RANK, PROCEED AND TURN LEFT INTO BLYVOOR ROAD, PROCEED AND TURN LEFT INTO N12, TURN RIGHT INTO ELANDSFONTEIN/FOCHVILLE ROAD, PROCEED AND TURN RIGHT INTO KOKOSI TOWNSHIP, TURN LEFT INTO BEN SHIBURU STREET, PROCEED INTO KOKOSI TAXI RANK, DROP OFF AND LOAD, RETURN BACK INTO ELANDSFONTEIN/FOCHVILLE ROAD, PROCEED TO ZENEX GARAGE DROP OFF AND LOAD, TURN RIGHT INTO STEYN STREET, TURN LEFT INTO SKOOL STREET, PROCEED INTO FOCHVILLE MAIN TAXI RANK, DROP OFF AND LOAD AND BACK THE SAME ROUTE.

- 7.1.1.2. ELANDSRAND GOLD MINE TAXI RANK (Origin), CARLETONVILLE MAIN TAXI RANK (Destination) -GPWRDMWETA1903(1001HC10000M00050431)FROM ELANDSRAND TAXI RANK, LOAD, PROCEED AND TURN RIGHT INTO BLYVOOR ROAD, DROP OFF AND LOAD AT BLYVOOR SPAR, PROCEED TO NEW VILLAGE, DROP OFF AND LOAD, PROCEED AND PASS BLYVOOR LAERSKOOL AND POST OFFICE, TURN RIGHT INTO R501 TURN LEFT INTO DOLOMITE STREET, TURN RIGHT INTO KAOLIN STREET, TURN LEFT AT OLD OK STORE, TURN RIGHT INTO ONYX DRIVE, PROCEED AND TURN RIGHT INTO CARLTONVILLE MAIN TAXI RANK, DROP OFF AND LOAD AND BACK THE SAME ROUTE.
- 7.1.1.3. WEDELA MAIN TAXI RANK (Origin), CARLETONVILLE MAIN TAXI RANK (Destination) -GPWRDMWETA1902(10000B10000M00050432)FROM WEDELA MAIN TAXI RANK, LOAD PROCEED TO ELANDSRAND, TURN RIGHT INTO BLYVOOR ROAD, DROP OFF AND LOAD, PROCEED PASS BLYVOOR MINES, TURN RIGHT INTO R501 TURN LEFT INTO DOLOMITE STREET, TURN RIGHT INTO KAOLIN STREET, TURN LEFT AT OLD OK STORE, TURN RIGHT INTO ONYX DRIVE, TURN RIGHT INTO CARLTONVILLE MAIN TAXI RANK, DROP OFF AND LOAD AND BACK THE SAME ROUTE
- 7.1.1.4. WEDELA MAIN TAXI RANK (Origin), FOCHVILLE MAIN TAXI RANK (Destination) -GPWRDMWETA1912(10000B1001HD00050433)FROM WEDELA MAIN TAXI RANK, LOAD, PROCEED PASS EXT-3, PROCEED AND TURN LEFT INTO BLYVOOR ROAD, TURN LEFT INTO N12, PROCEED AND TURN RIGHT INTO ELANDSFONTEIN, FOCHVILLE ROAD, PROCEED AND TURN RIGHT INTO KOKOSI TOWNSHIP, TURN LEFT INTO BEN SHIBURU STREET AND PROCEED TO KOKOSI TAXI RANK, DROP OFF, TURN BACK INTO ELANDSFONTEIN AND FOCHVILLE ROAD, PROCEED TO ZENEX GARAGE, DROP OFF AND LOAD, TURN RIGHT INTO STEYN STREET, TURN LEFT INTO SKOOL STREET, PROCEED INTO FOCHVILLE MAIN TAXI RANK, DROP OFF AND LOAD.RETURN THE SAME ROUTE.
- 7.1.1.5. WEDELA MAIN TAXI RANK (Origin), WESTERN DEEP LEVEL MINE TAXI RANK (Destination) -GPWRDMWETA1904(10000B1001HE00050435)FROM WEDELA MAIN TAXI RANK, LOAD, PROCEED TO WESTERN DEEP LEVELS; MPONENG MINE AND SAVUKA MINE, DROP OFF AND LOAD, PROCEED TO EKHAYELIHLE SETTLEMENT, DROP OFF AND LOAD, PROCEED TO TAUTONA MINE DROP OFF AND LOAD.RETURN THE SAME ROUTE.

1) AOGPGP0110187 2) V VHUROMU 750924586 9	8081 3) 4651 MANDELA STR, WEDELA EXT 3, CARLTONVILLE, 2499 WEDELA TAXI ASSOCIATION
4) not available New OL	5) 1 x 14 (Seating)
6)	Gazette Number: WR30 (18 Apr 2012)

7.1.) Proposed List of Routes

7.1.1.) Minibus taxi-type service

- 7.1.1.1. WEDELA MAIN TAXI RANK (Origin), FOCHVILLE MAIN TAXI RANK (Destination) -GPWRDMWETA1912(10000B1001HD00050433)FROM WEDELA MAIN TAXI RANK, LOAD, PROCEED PASS EXT-3, PROCEED AND TURN LEFT INTO BLYVOOR ROAD, TURN LEFT INTO N12, PROCEED AND TURN RIGHT INTO ELANDSFONTEIN, FOCHVILLE ROAD, PROCEED AND TURN RIGHT INTO KOKOSI TOWNSHIP, TURN LEFT INTO BEN SHIBURU STREET AND PROCEED TO KOKOSI TAXI RANK, DROP OFF, TURN BACK INTO ELANDSFONTEIN AND FOCHVILLE ROAD, PROCEED TO ZENEX GARAGE, DROP OFF AND LOAD, TURN RIGHT INTO STEYN STREET, TURN LEFT INTO SKOOL STREET, PROCEED INTO FOCHVILLE MAIN TAXI RANK, DROP OFF AND LOAD.RETURN THE SAME ROUTE.
- 7.1.1.2. WEDELA MAIN TAXI RANK (Origin), WESTERN DEEP LEVEL MINE TAXI RANK (Destination) -GPWRDMWETA1904(10000B1001HE00050435)FROM WEDELA MAIN TAXI RANK, LOAD, PROCEED TO WESTERN DEEP LEVELS; MPONENG MINE AND SAVUKA MINE, DROP OFF AND LOAD, PROCEED TO EKHAYELIHLE SETTLEMENT, DROP OFF AND LOAD, PROCEED TO TAUTONA MINE DROP OFF AND LOAD.RETURN THE SAME ROUTE.
- 7.1.1.3. ELANDSRAND GOLD MINE TAXI RANK (Origin), CARLETONVILLE MAIN TAXI RANK (Destination) -GPWRDMWETA1903(1001HC10000M00050431)FROM ELANDSRAND TAXI RANK, LOAD, PROCEED AND TURN RIGHT INTO BLYVOOR ROAD, DROP OFF AND LOAD AT BLYVOOR SPAR, PROCEED TO NEW VILLAGE, DROP OFF AND LOAD, PROCEED AND PASS BLYVOOR LAERSKOOL AND POST OFFICE, TURN RIGHT INTO R501 TURN LEFT INTO DOLOMITE STREET, TURN RIGHT INTO KAOLIN STREET, TURN LEFT AT OLD OK STORE, TURN RIGHT INTO ONYX DRIVE, PROCEED AND TURN RIGHT INTO CARLTONVILLE MAIN TAXI RANK, DROP

OFF AND LOAD AND BACK THE SAME ROUTE.

- 7.1.1.4. WEDELA MAIN TAXI RANK (Origin), CARLETONVILLE MAIN TAXI RANK (Destination) -GPWRDMWETA1902(10000B10000M00050432)FROM WEDELA MAIN TAXI RANK, LOAD PROCEED TO ELANDSRAND, TURN RIGHT INTO BLYVOOR ROAD, DROP OFF AND LOAD, PROCEED PASS BLYVOOR MINES, TURN RIGHT INTO R501 TURN LEFT INTO DOLOMITE STREET, TURN RIGHT INTO KAOLIN STREET, TURN LEFT AT OLD OK STORE, TURN RIGHT INTO ONYX DRIVE, TURN RIGHT INTO CARLTONVILLE MAIN TAXI RANK, DROP OFF AND LOAD AND BACK THE SAME ROUTE
- 7.1.1.5. ELANDSRAND GOLD MINE TAXI RANK (Origin), FOCHVILLE MAIN TAXI RANK (Destination) -GPWRDMWETA1913(1001HC1001HD00050429)FROM ELANDSRAND D MINE TAXI RANK, PROCEED AND TURN LEFT INTO BLYVOOR ROAD, PROCEED AND TURN LEFT INTO N12, TURN RIGHT INTO ELANDSFONTEIN/FOCHVILLE ROAD, PROCEED AND TURN RIGHT INTO KOKOSI TOWNSHIP, TURN LEFT INTO BEN SHIBURU STREET, PROCEED INTO KOKOSI TAXI RANK, DROP OFF AND LOAD, RETURN BACK INTO ELANDSFONTEIN/FOCHVILLE ROAD, PROCEED TO ZENEX GARAGE DROP OFF AND LOAD, TURN RIGHT INTO STEYN STREET, TURN LEFT INTO SKOOL STREET, PROCEED INTO FOCHVILLE MAIN TAXI RANK, DROP OFF AND LOAD AND BACK THE SAME ROUTE.

- 1) AOGPGP0110188 2) V VHUROMU 7509245868081
- 3) 4651 MANDELA STR, WEDELA EXT 3, CARLTONVILLE, 2499 WEDELA TAXI ASSOCIATION

- 4) not available New OL
- 6)

0

- 5) 1 x 14 (Seating)
- Gazette Number: WR30 (18 Apr 2012)

- -,
- 7.1.) Proposed List of Routes7.1.1.) Minibus taxi-type service
- 7.1.1.1. ELANDSRAND GOLD MINE TAXI RANK (Origin), FOCHVILLE MAIN TAXI RANK (Destination) -GPWRDMWETA1913(1001HC1001HD00050429)FROM ELANDSRAND D MINE TAXI RANK, PROCEED AND TURN LEFT INTO BLYVOOR ROAD, PROCEED AND TURN LEFT INTO N12, TURN RIGHT INTO ELANDSFONTEIN/FOCHVILLE ROAD, PROCEED AND TURN RIGHT INTO KOKOSI TOWNSHIP, TURN LEFT INTO BEN SHIBURU STREET, PROCEED INTO KOKOSI TAXI RANK, DROP OFF AND LOAD, RETURN BACK INTO ELANDSFONTEIN/FOCHVILLE ROAD, PROCEED TO ZENEX GARAGE DROP OFF AND LOAD, TURN RIGHT INTO STEYN STREET, TURN LEFT INTO SKOOL STREET, PROCEED INTO FOCHVILLE MAIN TAXI RANK, DROP OFF AND LOAD AND BACK THE SAME ROUTE.
- 7.1.1.2. ELANDSRAND GOLD MINE TAXI RANK (Origin), CARLETONVILLE MAIN TAXI RANK (Destination) -GPWRDMWETA1903(1001HC10000M00050431)FROM ELANDSRAND TAXI RANK, LOAD, PROCEED AND TURN RIGHT INTO BLYVOOR ROAD, DROP OFF AND LOAD AT BLYVOOR SPAR, PROCEED TO NEW VILLAGE, DROP OFF AND LOAD, PROCEED AND PASS BLYVOOR LAERSKOOL AND POST OFFICE, TURN RIGHT INTO R501 TURN LEFT INTO DOLOMITE STREET, TURN RIGHT INTO KAOLIN STREET, TURN LEFT AT OLD OK STORE, TURN RIGHT INTO ONYX DRIVE, PROCEED AND TURN RIGHT INTO CARLTONVILLE MAIN TAXI RANK, DROP OFF AND LOAD AND BACK THE SAME ROUTE.
- 7.1.1.3. WEDELA MAIN TAXI RANK (Origin), CARLETONVILLE MAIN TAXI RANK (Destination) -GPWRDMWETA1902(10000B10000M00050432)FROM WEDELA MAIN TAXI RANK, LOAD PROCEED TO ELANDSRAND, TURN RIGHT INTO BLYVOOR ROAD, DROP OFF AND LOAD, PROCEED PASS BLYVOOR MINES, TURN RIGHT INTO R501 TURN LEFT INTO DOLOMITE STREET, TURN RIGHT INTO KAOLIN STREET, TURN LEFT AT OLD OK STORE, TURN RIGHT INTO ONYX DRIVE, TURN RIGHT INTO CARLTONVILLE MAIN TAXI RANK, DROP OFF AND LOAD AND BACK THE SAME ROUTE
- 7.1.1.4. WEDELA MAIN TAXI RANK (Origin), FOCHVILLE MAIN TAXI RANK (Destination) -GPWRDMWETA1912(10000B1001HD00050433)FROM WEDELA MAIN TAXI RANK, LOAD, PROCEED PASS EXT-3, PROCEED AND TURN LEFT INTO BLYVOOR ROAD, TURN LEFT INTO N12, PROCEED AND TURN RIGHT INTO ELANDSFONTEIN, FOCHVILLE ROAD, PROCEED AND TURN RIGHT INTO KOKOSI TOWNSHIP, TURN LEFT INTO BEN SHIBURU STREET AND PROCEED TO KOKOSI TAXI RANK, DROP OFF, TURN BACK INTO ELANDSFONTEIN AND FOCHVILLE ROAD, PROCEED TO ZENEX GARAGE, DROP OFF AND LOAD, TURN RIGHT INTO STEYN STREET, TURN LEFT INTO SKOOL STREET, PROCEED INTO FOCHVILLE MAIN TAXI RANK, DROP OFF AND LOAD.RETURN THE SAME ROUTE.
- 7.1.1.5. WEDELA MAIN TAXI RANK (Origin), WESTERN DEEP LEVEL MINE TAXI RANK (Destination) -GPWRDMWETA1904(10000B1001HE00050435)FROM WEDELA MAIN TAXI RANK, LOAD, PROCEED TO WESTERN DEEP LEVELS; MPONENG MINE AND SAVUKA MINE, DROP OFF AND LOAD, PROCEED TO EKHAYELIHLE SETTLEMENT, DROP OFF AND LOAD, PROCEED TO TAUTONA MINE DROP OFF AND LOAD.RETURN THE SAME ROUTE.

1) AOGPGP0110484 2) TS MAMOGWA 6602126152088 8	 2081 LIESBECK, TOEKOMSRUS, TOEKOMSRUS, 1759 Krugersdorp Zeerust Long Distance Transport Association
4) not available New OL	5) 1 x 14 (Seating)
6)	Gazette Number: WR30 (18 Apr 2012)
7.1.) Proposed List of Routes	

- 7.1.1.) Minibus taxi-type service
- 7.1.1.1. KRUGERSDORP STATION MAIN TAXI RANK (Origin), PARK CITY MAIN TAXI RANK (Johannesburg) (Destination) -GPWRDMKRUZELDTA1002(1000CE1000Z710050501)KRUGERSDORP STATION MAIN TAXI RANK, LOAD, PROCEED AND ENTER MARKET STREET, TURN RIGHT INTO LUIPAARD STREET, PROCEED INTO BARRAT ROAD. TURN RIGHT INTO ONTDEKKERS ROAD, PROCEED AND PASS NEWLANDS AT BRIXTON, PROCEED TO SMIT STREET AND TURN RIGHT INTO WANDERERS STREET TAXI RANK, DROP OFF AND LOAD.

RETURN TRIP

FROM JHB PARK CITY MAIN TAXI RANK, TURN RIGHT INTO WANDERES STREET, TURN RIGHT INTO DE VILLIERS STREET, TURN RIGHT INTO RISSIK STREET, TURN LEFT INTO WOLMARANS STREET, PROCEED STRAIGHT THROUGH TO ONDEKKERS, TURN LEFT INTO VOORTREKKER STREET, PROCEED AND TURN RIGHT INT MAIN ROAD, PROCEED INTO LUIPARD STREET, TURN LEFT INTO MARKET STREET, PROCEED INTO KRUGERSDORP MAIN TAXI RANK, DROP OFF AND LOAD. PICK-UP POINTS UP TO DE LA REY, ON FORWARD ROUTE. AND DROP OFF AND PICK UP FROM BRIXTON ON RETURN TRIP.

- 7.1.1.2. KRUGERSDORP STATION MAIN TAXI RANK (Origin), ROODEPOORT MAIN TAXI RANK (Destination) -GPWRDMKRUZELDTA1001(1000CE1001HI10050505)KRUGERSDORP STATION MAIN TAXI RANK, LOAD, TURN RIGHT MARKET STREET, TURN RIGHT AT LUIPAARD STREET, PROCEED STRAIGHT INTO BARRAT ROAD, TURN RIGHT INTO ONTDEKKERS ROAD, PASS WITPOORTJIE STATION. TURN RIGHT AT PROGRESS STREET, ENTER MAIN STREET AND TURN LEFT AT STATION STREET, ENTER ROODEPOORT TAXI RANK, DROP OFF AND LOAD AND BACK THE SAME ROUTE.
- 7.1.1.3. KRUGERSDORP STATION MAIN TAXI RANK (Origin), RANDFONTEIN STATION MAIN TAXI RANK (Destination) -GPWRDM(KRUZELDTA)0903(1000CE1001G110121845)KRUGERSDORP STATION MAIN TAXI RANK, LOAD, PROCEED INTO GEORGE NORTON STREET, TURN LEFT INTO MILLS STREET, TURN RIGHT INTO R28, TURN RIGHT AT RAILWAY STREET. PROCEED TO RANDFONTEIN STATION MAIN TAXI RANK, DROP OFF AND LOAD. RETURN USING THE SAME ROUTE.

VARIOUS DROP OFFS AND PICK UPS ALONG THE SAME ROUTE

1) AOGPGP0110709 2) MP MITHANI 5710085276086 2	3) 186 NZAMA STREET, BEKKERSDAL, WESTONARIA, 1780 GREATER WESTONARIA TRANSPORT SERVICES
4) not available New OL	5) 1 x 13 (Seating)
6)	Gazette Number: WR30 (18 Apr 2012)

7.1.) Proposed List of Routes

7.1.1.) Minibus taxi-type service

- 7.1.1.1. BEKKERSDAL MAIN TAXI RANK KHOMO-EA-HLABA (Origin), KLOOF MINE TAXI RANK (Destination) -GPWRDMGWTS0519(1001H51001GX00050378)FROM BEKKERSDAL MAIN RANK INTO KHOMO-EA-HLABA STREET, LOAD, TURN LEFT INTO R28, PROCEED PAST SIMUNYE SETTLEMENT INTO FOURWAY STOP, THEN TURN RIGHT INTO N12, PROCEED TILL PROTEA, DROP OFF AND LOAD ALONG THE ROAD, PROCEED TILL LIBANON PRIVATE ROAD, DROP OFF AND PICK UP ALONG THE ROAD, PROCEED AND TURN LEFT INTO GLENHARVIE PRIVATE ROAD, PROCEED AND TURN LEFT INTO BARNSKLOOF DRIVE, DROP OFF AND PICK UP NEXT TO TOTAL GARAGE, PROCEED AND DROP OFF ALONG THE ROAD TILL STOP SIGN, THEN TURN LEFT INTO WATERSKLOOF STREET, PROCEED PASSING FOUR-WAY STOP, TURN RIGHT INTO BLOMSKLOOF STREET, DROP OFF AND PICK UP AT SPAR, PROCEED AND TURN RIGHT INTO DEVILLIERS KLOOF STREET, DROP OFF AND PICK UP AT SPAR, PROCEED AND TURN RIGHT INTO DEVILLIERS KLOOF STREET, DROP OFF AND PICK UP TILL T-JUNCTION, TURN LEFT INTO PROTEA STREET, PROCEED AND DROP OFF/PICK UP TILL PINE STREET AND RETURN THE SAME ROUTE, TURN LEFT INTO GLENHARVIE/KLOOF PRIVATE ROAD, PROCEED PASS KLOOF MINE OFFICES, DROP OFF AND PICK UP ALONG THE ROAD, PROCEED TO THREE WAY STOP AND TURN LEFT INTO KLOOF MINE TAXI RANK, DROP OFF AND LOAD AND BACK THE SAME ROUTE.
- 7.1.1.2. BEKKERSDAL MAIN TAXI RANK KHOMO-EA-HLABA (Origin), ELISBURG MINE TAXI RANK (Destination) -GPWRDMGWTS0518(1000141001GW00050379)FROM BEKKERSDAL MAIN RANK INTO KHOMO-EA-HLABA STREET, LOAD; PROCEED TO R28 ROAD, TURN LEFT INTO R28, THEN PROCEED STRAIGHT AND CROSS THE FOUR WAY STOP, DROP OFF AND PICK UP, THEN TURN RIGHT INTO A ROAD WHICH PASSES HILLSHAVEN, THEN TURN LEFT INTO A ROAD LEADING TOWARD THE MINE AND TURN LEFT INTO A PRIVATE MINE ROAD LEADING TO ELISBURG MINE RANK AND RETURN THE SAME ROUTE
- 7.1.1.3. BEKKERSDAL MAIN TAXI RANK KHOMO-EA-HLABA (Origin), POORTJIE MAIN TAXI RANK (Destination) -GPWRDMGWTS0516(1000141001H000050380)FROM BEKKERSDAL MAIN RANK KHOMO-EA-HLABA STREET, LOAD, TURN LEFT INTO R28, PROCEED PAST SIMUNYE SETTLEMENT, PROCEED PASS FOUR WAY STOP, PROCEED ALONG R28 TO ENGEN GARAGE, DROP OFF AND PICK UP, THEN PROCEED STRAIGHT ALONG A ROAD LEADING TO VEREENIGING THEN TURN LEFT INTO A ROAD LEADING TO POORTJIE TAXI RANK, DROP OFF AND LOAD AND RETURN THE SAME ROUTE.
- 7.1.1.4. WESTONARIA MAIN TAXI RANK (DAVIES STREET) (Origin), WESTERN AREAS MINE MAIN TAXI RANK (Destination) - GPWRDMGWTS0508(1000141001GV00050381)FROM WESTONARIA DAVIES STREET RANK, LOAD, PROCEED INTO PRESIDENT STREET, PROCEED INTO VAN RIEBECK STREET, PROCEED INTO NEPTUNUS STREET, THEN TURN RIGHT INTO R28, PROCEED AND TURN LEFT INTO N12, THEN TURN RIGHT INTO A PRIVATE ROAD LEADING STRAIGHT TO WESTERN AREAS MINE TAXI RANK, DROP OFF AND LOAD AND RETURN THE SAME

ROUTE.

7.1.1.5. BEKKERSDAL MAIN TAXI RANK KHOMO-EA-HLABA (Origin), LEEUDOORN MINE TAXI RANK (Destination) -GPWRDMGWTS0533(1000141001GY00050382)FROM BEKKERSDAL MAIN RANK, LOAD, TURN LEFT INTO KHOMO-EA-HLABA STREET, PROCEED AND TURN LEFT INTO R28, THEN TURN RIGHT INTO N12, TURN LEFT INTO PRIVATE ROAD PASSING GLENHARVIE, THEN TURN RIGHT INTO LEEUDORN MINE TAXI RANK, DROP OFF AND LOAD. AND RETURN SAME ROUTE

7.1.1.6. BEKKERSDAL MAIN TAXI RANK KHOMO-EA-HLABA (Origin), LIBANON MINE TAXI RANK (Destination) -GPWRDMGWTS0534(1000141001GZ00050383)FROM BEKEKRSDAL MAIN RANK, LOAD, TURN LEFT INTO KHOMO-EA-HLABA STREET, PROCEED AND TURN LEFT INTO R28, TURN RIGHT INTO VANDERBIJL STREET, TURN LEFT AND PROCEED OVER RAILWAY LINE, TURN RIGHT INTO BRIDGES STREET, THEN PROCEED STRAIGHT TO LIBANON MINE TAXI RANK, DROP OFF AND LOAD RETURN USING SAME ROUTE BACK TO BEKKERSDAL

- 7.1.1.7. BEKKERSDAL MAIN TAXI RANK KHOMO-EA-HLABA (Origin), KLOOF MINE TAXI RANK (Destination) -GWRDMGWTS0536(1000141001GX00050384)FROM BEKKERSDAL MAIN RANK, LOAD, TURN LEFT INTO KHOMO-EA-HLABA STREET, PROCEED AND TURN LEFT INTO R28, TURN RIGHT INTO N12, THEN TURN LEFT INTO ROAD PASSING GLENHARVIE, THEN TURN LEFT INTO PRIVATE ROAD LEADING STRAIGHT TO KLOOF MINE TAXI RANK, DROP OFF AND LOAD AND RETURN BACK SAME ROUTE
- 7.1.1.8. BEKKERSDAL MAIN TAXI RANK KHOMO-EA-HLABA (Origin), CARLETONVILLE MAIN TAXI RANK (Destination) -GPWRDMGWTS0535(10001410000M10050385)FROM BEKKERSDAL MAIN RANK, LOAD, TURN LEFT INTO KHOMO-EA-HLABA STREET, PROCEED AND TURN LEFT INTO R28, PROCEED TILL FOUR-WAY STOP (JHB-POTCH), TURN RIGHT INTO N12 WEST, PROCEED AND TURN RIGHT INTO R501, PROCEED UNTIL FOUR-WAY STOP, TURN RIGHT INTO ADNEW STREET, PROCEED OVER RAILWAY LINE INTO AGATE STREET, PROCEED ACROSS ANNAN ROAD, PROCEED INTO ONXY AVENUE, THEN TURN LEFT INTO CARLETONVILLE TAXI RANK, DROP OFF AND LOAD AND BACK THE SAME ROUTE
- 7.1.1.9. BEKKERSDAL MAIN TAXI RANK KHOMO-EA-HLABA (Origin), ELISBURG MINE TAXI RANK (Destination) -GPWRDMGWTS0537(1000141001GW00050386)FROM BEKKERSDAL MAIN RANK, LOAD, TURN LEFT INTO KHOMO-EA-HLABA STREET, PROCEED AND TURN LEFT INTO R28, TURN RIGHT INTO N12, PROCEED STRAIGHT UNTIL TURNING RIGHT INTO ROAD PASSING HILLSHAVEN, TURN LEFT INTO ROAD LEADING TO ELISBURG MINE TAXI RANK, DROP OFF AND LOAD AND RETURN BACK TO BEKKERSDAL PASS WESTONARIA
- 7.1.1.1 BEKKERSDAL MAIN TAXI RANK KHOMO-EA-HLABA (Origin), VENTERSPOST AND TOWNSHIP PICK UP POINT NEXT TO POST OFFICE (Destination) - GPWRDMGWTS0532(1000141001H100050387)FROM BEKKERSDAL MAIN RANK, LOAD, TURN LEFT INTO KHOMO-EA-HLABA STREET, PROCEED STRAIGHT AND PASS THE R28, TURN RIGHT INTO A ROAD LEADING TO VENTERSPOST, PROCEED AND DROP OFF AT STOP SIGN, TURN RIGHT INTO VENTERSPOST PRIVATE ROAD, PROCEED AND ENTER VENTERSPOST TOWNSHIP TEMPORARY TAXI RANK NEXT TO POST OFFICE, DROP OFF AND LOAD. RETURN BACK THE SAME ROUTE
- 7.1.1.1 BEKKERSDAL MAIN TAXI RANK KHOMO-EA-HLABA (Origin), LERATON HOSPITAL TAXI RANK (Destination) -GPWRDMGWTS0531(1000141001H910050388)FROM BEKKERSDAL MAIN RANK, LOAD, TURN LEFT INTO KHOMO-EA-HLABA STREET, TURN LEFT INTO PANYA-PANYA STREET, PROCEED TO THE NORTH WEST EXIT, TURN RIGHT INTO THE ROAD BETWEEN R28 & R558, THEN STRAIGHT AND TURN LEFT INTO R559. THEN STRAIGHT AND PASS A FOURWAY STOP, AND LEFT INTO LERATONG HOSPITAL MAIN TAXI RANK, DROP OFF AND LOAD. AND RETURN SAME ROUTE
- 7.1.1.1 BEKKERSDAL MAIN TAXI RANK KHOMO-EA-HLABA (Origin), COOKE 1, 2,3 & DOORNKOP MINE TAXI RANK (Destination) - GPWRDMGWTS0530(1000141001HA10050389)FROM BEKKERSDAL MAIN RANK, LOAD, TURN LEFT INTO KHOMO-EA-HLABA STREET, TURN LEFT INTO PANYA-PANYA STREET, THEN PROCEED TOWARDS THE NORTH-WEST, EXIT INTO THE ROAD BETWEEN R28 & R559, THEN TURN RIGHT INTO COOKE 2 MINE RANK, DROP OFF AND LOAD, PROCEED TO COOKE 3 MINE RANK, DROP OFF AND LOAD,PROCEED TO COOKE 1 MINE RANK, DROP OFF AND LOAD,RETURN BACK TO R559, PROCEED AND TURN LEFT INTO R558, PROCEED AND RETURN THE SAME ROUTE TO BEKKERSDAL
- 7.1.1.1 BEKKERSDAL MAIN TAXI RANK KHOMO-EA-HLABA (Origin), LENASIA & BARA MAIN TAXI RANK (STATRADE ROUTE MALL) (Destination) GPWRDMGWTS0521(1000141001H200050390)FROM BEKKERSDAL MAIN RANK,

RIGHT INTO KHOMO-EA-HLABA STREET, LOAD, THEN TURN LEFT INTO R28, THEN TURN LEFT INTO N12 LEADING TO JOHANNESBURG, THEN TURN RIGHT INTO R558 LEADING TO LENASIA, THEN TURN LEFT AND PROCEED OVER THE RAILWAY CROSSING, PROCEED TO MAIN RANK TRADE ROUTE MALL, DROP OFF, THEN BACK TO N12 LEADING TO JOHANNESBURG, THEN TURN LEFT INTO OLD POTCHEFSTROOM ROAD, STRAIGHT, PASS PROTEA GARDENS MALL, DROP OFF, PROCEED TO MOROKA POLICE STATION, DROP OFF ALONG THE ROAD, PROCEED TO PIMVILLE, DROP OFF, PROCEED TO BARAGWANATH TAXI RANK, DROP OFF AND LOAD AND RETURN THE SAME ROUTE.

- 7.1.1.1 BEKKERSDAL MAIN TAXI RANK KHOMO-EA-HLABA (Origin), WESTERN AREAS MINE MAIN TAXI RANK (Destination) - GPWRDMGWTS0517(1000141001GV00050391)FROM BEKKERSDAL MAIN RANK KHOMO-EA-HLABA STREET, LOAD,TURN LEFT INTO R28 PROCEED, PROCEED PAST SIMUNYE SETTLEMENT, PROCEED TO FOUR WAY STOP, DROP OFF AND LOAD THEN TURN LEFT INTO N12, THEN TURN RIGHT INTO A PRIVATE ROAD LEADING STRAIGHT TO WESTERN AREAS MINE TAXI RANK, DROP OFF AND LOAD AND RETURN THE SAME ROUTE
- 7.1.1.1 BEKKERSDAL MAIN TAXI RANK KHOMO-EA-HLABA (Origin), WESTONARIA MAIN TAXI RANK (EDWARD STREET) (Destination) - GPWRDMGWTS0505(1000141001GU00050392)FROM BEKKERSDAL MAIN TAXI RANK, LOAD, TURN RIGHT INTO KHOMO-EA-HLABA STREET, PROCEED AND TURN LEFT INTO R28, PROCEED AND TURN RIGHT INTO VAN DER BEIJL STREET. DROP OFF AND PICK UP, PROCEED TO GRINAKER, DROP OFF AND PICK UP, THEN TURN LEFT TO RAILWAY CROSSING, THEN TURN RIGHT INTO INDUSTRIAL AREA INTO DARFCALL STREET, PROCEED AND TURN LEFT INTO EDWARD AVENUE, PROCEED AND TURN RIGHT INTO THE WESTONARIA EDWARD STREET TAXI RANK. DROP OFF AND LOAD.

RETURN THE SAM EROUTE

ALTERNATIVELY: FROM R28, DROP OFF AT REAKAGA ROAD, PROCEED AND TURN BACK INTO EDWARD STREET, PROCEED ON EDWARD AND DROP OFF ALONG THE ROAD, PROCEED UNTIL YOU EBTER THE WESTONARION EDWARD STREET TAXI RANK

RETURN: TURN RIGHT INTO FORBES STREET, TURN LEFT INTO BOTHA STREET, TURN RIGHT INTO EDWARD STREET, AND PROCEED THROUGH THE SAME ROUTE TO BEKKERSDAL MAIN TAXI RANK.

- 7.1.1.1 BEKKERSDAL MAIN TAXI RANK KHOMO-EA-HLABA (Origin), CARLETONVILLE MAIN TAXI RANK (Destination) -GPWRDMGWTS0529(10001410000M10050393)FROM BEKKERSDAL TAXI RANK ON KHOMO-EA-HLABA STREET, LOAD, TURN LEFT INTO R28, PROCEED PAST SIMUNYE SETTLEMENT UNTIL FOURWAY STOP (JOHANNESBURG-POTCHEFSTROOM). TURN RIGHT INTO N12 WEST, PROCEED AND TURN RIGHT INTO R501, PROCEED TO COROBRICK, DROP OFF, PROCEED TO EAST-DRIEFONTEIN ROAD, DROP OFF, PROCEED TO WEST-DRIEFONTEIN ROAD, DROP OFF, PROCEED TO FOURWAY STOP, TURN RIGHT INTO AGNEW ROAD, PROCEED OVER RAILWAY LINE INTO AGATE STREET, PROCEED PASS ANNAN ROAD, THEN TURN INTO ONXY AVENUE, AND THEN TURN LEFT INTO CARLETONVILLE TAXI RANK, DROP OFF AND LOAD AND BACK THE SAME ROUTE
- 7.1.1.1 BEKKERSDAL MAIN TAXI RANK KHOMO-EA-HLABA (Origin), JOHANNESBURG WANDERES MAIN RANK (Destination) - GPWRDMGWTS0524(1000141001H600050394)FROM BEKKERSDAL TAXI RANK, LOAD, PROCEED INTO KHOMO-EA-HLABA STREET, PROCEED PASS BEKKERSDAL WEST CLINIC UNTIL STOP SIGN, TURN RIGHT INTO R28. AT THE FOUR-WAY STOP, TURN LEFT INTO N12, PROCEED PASS ZUURBEKOM GARAGE, DROP OFF AND PICK UP, PROCEED TO LENZ N12 ROBOT, DROP OFF ALONG THE ROAD, PROCEED PASS THE SOWETO TURN-OFF, PROCEED ON N12, TURN LEFT INTO M2 EAST AND THEN TURN INTO RISSIK STREET. TURN RIGHT INTO BREE STREET AND THEN TURN LEFT INTO WANDERERS STREET, PROCEED AND ENTER WANDERES TAXI RANK. DROP OFF AND LOAD AND BACK THE SAME ROUTE.
- 7.1.1.1 BEKKERSDAL MAIN TAXI RANK KHOMO-EA-HLABA (Origin), MACHAENENG TAXI RANK (Destination) -GPWRDMGWTS0547(1000141001H800050395)FROM BEKKERSDAL TAXI RANK, LOAD, TURN LEFT INTO KHOMO-EA-HLABA STREET, PROCEED AND TURN LEFT INTO R28 TO VEREENIGING, PROCEED AND PASS THE JHB-POTCH FOUR-WAY STOP. PROCEED ON R28 AND TURN LEFT INTO GOLDEN HIGHWAY, AND TURN RIGHT INTO EVATON. COLLECT HAWKERS FROM THE FOLLOWING ADDRESS – 293 AVENDAL RD, 276 BATES ROAD, 293 WEST ROAD, 380 AVONDAL ROAD, 277 AVONDAL RD BACK THE SAME ROUTE
- 7.1.1.1 WESTONARIA MAIN TAXI RANK (FORGES STREET) (Origin), RANDFONTEIN STATION MAIN TAXI RANK (Destination) - GPWRDMGWTS0501(1001GT1001G110050397)FROM WESTONARIA FORBES STREET MAIN TAXI RANK, LOAD, PROCEED INTO FORBES STREET, PROCEED INTO BOTHA STREET, PROCEED TO EDWARD STREET, PROCEED INTO R28, DROP-OFF AND LOAD NEXT TO SEGAETSHO ROAD, PROCEED TO NGQONYELA STREET, DROP -OFF AND PICK UP, PROCEED TO FOUR WAYS STOP, DROP OFF, PROCEED TO RANDFONTEIN MAIN REEF ROAD AND THEN TURN LEFT INTO TWEEDE STREET, TURN RIGHT INTO VILLAGE STREET, DROP OFF, PROCEED TO SUTHERLAND STREET, TURN RIGHT INTO RANDFONTEIN STATION MAIN TAXI RANK, DROP

OFF AND LOAD. RETURN THE SAME ROUTE

- 7.1.1.2 BEKKERSDAL MAIN TAXI RANK KHOMO-EA-HLABA (Origin), RANDFONTEIN STATION MAIN TAXI RANK (Destination) - GPWRDMGWTS0525(1000141001G110050398)FROM KHOMO-EA-HLABA STREET, LOAD, TURN RIGHT INTO R28 TO RANDFONTEIN, PROCEED TO PELZVALLEY ROAD, DROP OFF AND PICK UP ALONG THE ROAD, PROCEED TO SEGAETSHO ROAD, DROP OFF AND PICK UP, PROCEED TO NGQONYELA STREET, DROP OFF AND PICK UP, PROCEED TO FOUR WAY STOP, DROP OFF, PROCEED TO RANDFONTEIN MAIN REEF ROAD, TURN LEFT INTO TWEEDE STREET, AND TURN RIGHT INTO VILLAGE STREET, DROP OFF, PROCEED TO SUTHERLAND STREET, TURN LEFT AND ENTER RANDFONTEIN STATION MAIN TAXI RANK, DROP OFF AND LOAD AND RETURN SAME ROUTE.
- 7.1.1.2 WESTONARIA MAIN TAXI RANK (DAVIES STREET) (Origin), LEEUDOORN MINE TAXI RANK (Destination) -GPWRDMGWTS0512(1000VO1001GY00050399)FROM WESTONARIA DAVIES STREET MAIN RANK, LOAD, TURN LEFT INTO PRESIDENT STEIN STREET, PROCEED AND TURN RIGHT INTO VAN BIEBEEK STREET, TURN RIGHT INTO JAN BLIGNAUT ROAD, PROCEED AND JOIN N12 LEADING TO POTCEFSTROOM, THEN TURN LEFT INTO A PRIVATE ROAD, DROP OFF AND LOAD, PROCEED PASS GLENHARVIE, THEN TURN RIGHT INTO A PRIVATE ROAD LEADING TO LEEUDORN MINE TAXI RANK, DROP OFF AND LOAD AND RETURN THE SAME ROUTE
- 7.1.1.2 WESTONARIA MAIN TAXI RANK (DAVIES STREET) (Origin), POORTJIE MAIN TAXI RANK (Destination) -GPWRDMGWTS0515(1000VO1001H000050400)FROM WESTONARIA DAVIES STREET RANK, LOAD, PROCEED INTO PRESIDENT STREET, PROCEED INTO NEPTUNUS STREET, THEN TURN RIGHT INTO R28, PROCEED PASS FOUR WAY STOP, ALONG R28 DROP OFF, PROCEED TO ENGEN GARAGE DROP OFF AND PICK UP, PROCEED TO JACHFONTEIN, DROP OFF AND PICK UP, PROCEED AND TURN LEFT INTO A ROAD LEADING TO POORTJIE MAIN RANK, DROP OFF AND LOAD AND RETURN THE SAME ROUTE
- 7.1.1.2 BEKKERSDAL MAIN TAXI RANK KHOMO-EA-HLABA (Origin), WESTERN AREAS MINE MAIN TAXI RANK (Destination) - GPWRDMGWTS0538(1000VO1001GV00050401)FROM BEKKERSDAL MAIN TAXI RANK, LOAD, TURN LEFT INTO KHOMO-EA-HLABA STREET, TURN LEFT INTO R28, PROCEED PAST SIMUNYE SETTLEMENT, TURN LEFT INTO N12, THEN TURN RIGHT INTO PRIVATE ROAD LEADING TO WESTERN AREAS MINE TAXI RANK, DROP OFF AND LOAD. AND RETURN THE SAME ROUTE
- 7.1.1.2 WESTONARIA MAIN TAXI RANK (DAVIES STREET) (Origin), ELISBURG MINE TAXI RANK (Destination) -GPWRDMGWTS0509(1000VO1001GW00050402)FROM WESTONARIA DAVIES STREET RANK, LOAD, PROCEED INTO PRESIDENT STREET, PROCEED INTO VAN RIEBEECK STREET, PROCEED INTO NEPTUNUS STREET, THEN TURN RIGHT INTO R28, PROCEED PASS FOUR WAY STOP, DROP OFF AND PICK UP ALONG R28, PROCEED INTO R28 ROAD LEADING TO VEREENIGING, THEN TURN RIGHT INTO A PRIVATE ROAD PASSING HILLSHAVEN, DROP OFF AND PICK UP, THEN PROCEED INTO D1520 ROAD, TURN LEFT INTO A PRIVATE ROAD LEADING TO ELISBURG MINE TAXI RANK. DROP OFF AND LOAD AND RETURN THE SAME ROUTE.
- 7.1.1.2 WESTONARIA MAIN TAXI RANK (DAVIES STREET) (Origin), LENASIA & BARA STATION MAIN TAXI RANK (TRADE ROUTE MALL) (Destination) - GPWRDMGWTS0522(1000VO1001H300050403)FROM WESTONARIA DAVIES STREET RANK, LOAD, PROCEED INTO PRESIDENT STREET, PROCEED INTO VAN RIEBEECK STREET, PROCEED INTO NEPUTUNUS STREET, TURN RIGHT INTO R28, THEN LEFT INTO N12, PROCEED TO ZUURBEKOM GARAGE, DROP OFF AND LOAD, PROCEED INTO R558, LEADING TO LENASIA, PROCEED OVER THE RAILWAY CROSSING, PROCEED TO TRADE ROUTE MALL MAIN RANK, DROP OFF BACK, RETURN BACK TO N12 LEADING TO JOHANNESBURG, THEN TURN LEFT INTO OLD POTCHEFSTROOM ROAD, PROCEED TO PROTEA GARDEN MALL, DROP OFF, PROCEED TO MOROKA POLICE STATION, DROP OFF ALONG THE ROAD, PROCEED TO PIMVILLE, DROP OFF ALONG THE ROAD, PROCEED TO BARAGWANATH TAXI RANK, DROP OFF AND LOAD.

AND RETURN THE SAME ROUTE

7.1.1.2 WESTONARIA MAIN TAXI RANK (DAVIES STREET) (Origin), KLOOF MINE TAXI RANK (Destination) -GPWRDMGWTS0510(1000VO1001GX00050404)FROM WESTONARIA DAVIES STREET TAXI RANK, LOAD, TURN LEFT INTO PRESIDENT STYN STREET, TURN RIGHT INTO VAN RIEBEECK STREET, TURN RIGHT INTO JAN BLIGNAUT STREET, THEN TURN RIGHT INTO N12 LEADING TO POTCHEFSTROOM, THEN TURN LEFT INTO A PRIVATE ROAD, DROP OFF AND PICK UP, TURN LEFT INTO BURNSKLOOF DRIVE, DROP OFF NEXT TO TOTAL GARAGE, PROCEED AND TURN LEFT INTO WATERKLOOF STREET, PROCEED PASS FOURWAY STOP, TURN RIGHT INTO BLOMSKLOOF DRIVE, PROCEED AND DROP OFF, PROCEED AND TURN LEFT INTO POTFA AVENUE, DROP OFF, TURN BACK AT PINE STREET AND RETURN ALONG PROTEA AVENUE, TURN LEFT INTO GLENHARVIE ROAD, PROCEED PASS KLOOF MINE MAIN OFFICES, PROCEED AND TURN LEFT INTO THE KLOOF OLD POST OFFICES, PROCEED AND TURN RIGHT INTO THE MINE MAIN GATE, PROCEED INTO THE

MINE TAXI RANK, DROP OFF AND LOAD.RETURN THE SAME ROUTE

- 7.1.1.2 WESTONARIA MAIN TAXI RANK (EDWARD STREET) (Origin), COOKE 3 MINE TAXI RANK (Destination) -GPWRDMGWTS0527(1001GU1001HB10050405)FROM WESTONARIA EDWARD STREET MAIN TAXI RANK, LOAD, TURN RIGHT FORBES STREET, PROCEED AND TURN LEFT INTO VAN REEBIEK STREET, TURN LEFT INTO NEPTUNUS STREET, TURN RIGHT INTO R28, TURN LEFT INTO N12, PROCEED PASS SIMUNYE EXT 4, TURN LEFT INTO COOK SECTION PRIVATE RD, PROCEED ACROSS RAILWAY LINE, PROCEED AND ENTER COOK 3 MINE TAXI RANK, DROP OFF AND LOAD. RETURN THE SAME ROUTE
- 7.1.1.2 WESTONARIA MAIN TAXI RANK (DAVIES STREET) (Origin), VENTERSPOST AND TOWNSHIP PICK UP POINT NEXT TO POST OFFICE (Destination) - GPWRDMGWTS0520(1001GU1001H100050406)FROM WESTONARIA FORBES RANK, LOAD, TURN LEFT INTO FORBES STREET, THEN LEFT INTO CONDRINGTON STREET, THEN RIGHT OVER THE RAILWAY CROSSING, PROCEED AND TURN LEFT INTO VANDERBIJL STREET, PROCEED STRAIGHT TO VENTERPOST MINE, DROP OFF AND LOAD, THEN PROCEED TO VENTERPOST TOWNSHIP, DROP OFF AND LOAD. AND RETURN THE SAME ROUTE.
- 7.1.1.2 WESTONARIA MAIN TAXI RANK (DAVIES STREET) (Origin), RANDFONTEIN STATION MAIN TAXI RANK (Destination) - GPWRDMGWTS0526(1001GT1001G110050407)FROM FORBES STREET TAXI RANK, LOAD, PROCEED INTO FORBES STREET, PROCEED INTO BOTHA STREET, PROCEED UP TO EDWARDS STREET, TURN RIGHT INTO R28, PROCEED TO PEZVALLEY ROAD, DROP OFF, PROCEED TO SEGAETSHO ROAD DROP OFF, PROCEED TO NGQONYELA STREET, DROP OFF, PROCEED TO FOUR-WAY STOP, DROP OFF, PROCEED TO MAIN REEF ROAD IN RANDFONTEIN, TURN LEFT INTO TWEEDE STREET, TURN RIGHT INTO VILLAGE STREET, DROP OFF, PROCEED TO SUTHERLAND STREET, TURN LEFT INTO RANDFONTEIN STATION TAXI RANK, DROP OFF AND LOAD AND RETURN THE SAME ROUTE.
- 7.1.1.3 BEKKERSDAL MAIN TAXI RANK KHOMO-EA-HLABA (Origin), LEEUDOORN MINE TAXI RANK (Destination) -GPWRDMGWTS0511(1001H51001GY00051613)FROM BEKKERSDAL MAIN TAXI RANK, LOAD, TURN RIGHT INTO KHOMO-EA-HLABA STREET, PROCEED TO R28 ROAD, TURN LEFT INTO R28, THEN TURN RIGHT INTO N12, LEADING TO POTCHEFSTROOM, THEN TURN LEFT INTO A PRIVATE ROAD, DROP OFF AND LOAD, PROCEED PASS GLENHARVIE, THEN TURN RIGHT INTO A PRIVATE ROAD LEADING TO LEEUDORN MINE TAXI RANK DROP OFF AND LOAD AND RETURN THE SAME ROUTE.
- 7.1.1.3 WESTONARIA MAIN TAXI RANK (DAVIES STREET) (Origin), LIBANON MINE TAXI RANK (Destination) -GPWRDMGWTS0514(1000VO1001GZ00051614)FROM WESTONARIA DAVIES STREET TAXI RANK, LOAD, TURN LEFT INTO PRESIDENT STYN STREET, TURN RIGHT INTO BOTHA STREET WHICH JOINS BRIDGES STREET, THEN PROCEED STRAIGHT TO LIBANON MINE TAXI RANK. DROP OFF AND LOAD. AND RETURN THE SAME ROUTE
- 7.1.1.3 WESTONARIA MAIN TAXI RANK (DAVIES STREET) (Origin), CARLETONVILLE MAIN TAXI RANK (Destination) -GPWRDMGWTS0528(1000VO10000M10051617)FROM DAVIES STREET TAXI RANK, LOAD, PROCEED INTO ALLEN STREET, TURN RIGHT INTO BOTHA STREET, TURN LEFT INTO LIBANON GOLD MINE PRIVATE ROAD, THEN TURN RIGHT INTO N12 (JOHANNESBURG-POTCHEFSTROOM ROAD), THEN TURN RIGHT INTO R501, PROCEED PASS COROBRICK, DROP OFF, PROCEED TO EAST-DRIEFONTEIN ROAD, DROP OFF, PROCEED TO WEST-DRIEFONTEIN ROAD, DROP OFF, PROCEED TO FOUR WAY STOP, TURN INTO AGNEW STREET, PROCEED OVER RAILWAY LINE INTO AGATE STREET,PROCEED PASS ANNAN ROAD, THEN TURN INTO ONYX AVENUE, THEN TURN LEFT INTO CARLETONVILLE TAXI RANK, DROP OFF AND LOAD. AND BACK SAME ROUTE.
- 7.1.1.3 BEKKERSDAL MAIN TAXI RANK KHOMO-EA-HLABA (Origin), LIBANON MINE TAXI RANK (Destination) -GPWRDMGWTS0513(1001H51001GZ00050376)FROM BEKEKRSDAL MAIN RANK, LOAD, TURN LEFT INTO KHOMO-EA-HLABA STREET, PROCEED TO R28 ROAD,TURN LEFT INTO R28, TURN RIGHT INTO VANDERBIJL STREET, TURN LEFT AND PROCEED OVER THE RAIL-WAY CROSSING,THEN TURN RIGHT AND LEFT THEN PROCEED STRAIGHT AND TURN RIGHT INTO BRIDGES STREET, PROCEED STRAIGHT TO LIBANON MINE TAXI RANK, DROP OFF AND LOAD RETURN USING SAME ROUTE BACK TO BEKKERSDAL
- 7.1.1.3 BEKKERSDAL MAIN TAXI RANK KHOMO-EA-HLABA (Origin), POORTJIE MAIN TAXI RANK (Destination) -GWRDMGWTS0539(1001H51001H000050377)FROM BEKKERSDAL KHOMO-EA-HLABA TAXI RANK, LOAD, TURN LEFT INTO KHOMO-EA-HLABA STREET, PROCEED AND TURN LEFT INTO R28, PROCEED PASS FOURWAY STOP (JHB-POTCH), PROCEED ON R28 AND ENTER POORTJIE MAIN TAXI RANK, DROP OFF AND LOAD AND BACK USING SAME ROUTE TO BEKKERSDAL VIA WESTONARIA

3) 5177 RAMASIA STREET, MOHLAKENG, RANDFONTEIN, 1759 KAGISO JHB BARA

Gazette Number: WR30 (18 Apr 2012)

TRANSPORT SERVICES

5) 1 x 13 (Seating)

- 1) AOGPGP0110813 2) HG MATJEKE 6301195572082 6
- 4) not available New OL

6)

- 7.1.) Proposed List of Routes
- 7.1.1.) Minibus taxi-type service
- 7.1.1.1. LERATONG HOSPITAL MAIN TAXI RANK (Origin), BARAGWANATH MAIN TAXI RANK (JOHANNESBURG) (Destination) - GPWRDMKJBTS0605(1001FB1001GE10053951)DEPART FROM LERATONG HOSPITAL MAIN TAXI RANK, TURN RIGHT INTO ADCOCK ROAD, PROCEED INTO IMPALA ROAD RIGHT THROUGH UP TO PROTEA GLEN, TURN LEFT BOULEVARD ROAD, PROCEED TO MDLALOSE ROAD, TURN RIGHT INTO NDABA STREET, TURN LEFT INTO M68, PROCEED RIGHT THROUGH UP TO BARAGWANATH HOSPTAL MAIN TAXI RANK. RETURN USING SAME ROUTE DURING THE TRIPS TO BARAGWANATH HOSPITAL MAIN TAXI RANK THERE IS ONLY OFFLOADING AND

DURING THE TRIPS TO BARAGWANATH HOSPITAL MAIN TAXI RANK THERE IS ONLY OFFLOADING AND PICK-UPS ON RETURN TRIPS ONLY.

7.1.1.2. SWANEVILLE (LUSAKA) TEMPORARY ALLOCATED TAXI RANK AT THE BEGINNING OF SAN PIPER STREET (Origin), BARAGWANATH MAIN TAXI RANK (JOHANNESBURG) (Destination) -GPWRDMKJBTS0606(1001HF1001GE10053952)DEPART FROM SWANNEVILLE (LUSAKA) TEMPORARY ALLOCATED TAXI RANK AT THE BEGINNING OF SAN PIPER STREET, PROCEED AND TURN RIGHT INTO MAIN REEF ROAD, PRCEED AND TURN LEFT INTO IMPALA ROAD RIGHT THROUGH UP TO PROTEA GLEN, TURN LEFT INTO BOULEVARD ROAD, PROCEED TO MDLALOSE ROAD, TURN RIGHT INTO INDABA DRIVE, TURN LEFT INTO M68, PROCEED RIGHT THROUGH UP TO BARAGWANATH HOSPTAL MAIN TAXI RANK. RETURN USING SAME ROUTE

DURING THE TRIPS TO BARAGWANATH HOSPITAL MAIN TAXI RANK THERE IS ONLY OFFLOADING AND PICK-UPS ON RETURN TRIPS ONLY.

- 7.1.1.3. LERATONG HOSPITAL MAIN TAXI RANK (Origin), LENASIA STATION MAIN TAXI RANK (Destination) -GPWRDMKJBTS0607(1001FB1001HJ10053953)DEPART FROM LERATONG MAIN TAXI RANK, TURN RIGHT INTO ADCOCK ROAD, ENTER INTO IMPALA ROAD,PROCEED INTO R558, PASS GREEN VILLAGE AND PROTEA GLEN T-JUCTION, TURN LEFT INTO R559, CROSS POTCH ROAD. TURN LEFT INTO R558 TO LENZ/SYFERFONTEIN. PROCEED ON R558 LENS ROAD, CROSS OVER RAIL LINE AND TURN RIGHT INTO LENASIA DRIVE - INTO THE LENASIA STATION MAIN RANK ON THE LEFT. VARIOUS PICK-UPS AND DROP-OFFS ALONG THE ROAD TO AND FROM
- 7.1.1.4. LERATONG HOSPITAL MAIN TAXI RANK (Origin), JOHANNESBURG PARK CITY MAIN TAXI RANK (Destination) -GPWRDMKJBTS0601(1001H91001KS10053947)DEPART FROM LERATONG HOSPITAL MAIN TAXI RANK, TURN RIGHT INTO ADCOCK STREET, PROCEED TO THE INTERCECTION AND TURN LEFT INTO MAIN REEF ROAD, PROCEED PASS ROODEPOORT, PASS ROBERTSVILLE, PASS STORMHILL, PASS HIGH GATE SHOPPING CENTER, PROCEED WITH R41 PASS CRISIS, PAS FORDSBURG, PROCEDD PASS JHB CENTRAL POLICE STATION INTO MARKET STREET, TURN LEFT INTO SOUR STREET, PROCEED AND TURN RIGHT INTO BREE STREE, PROCEED AND TURN LEFT INTO RISSIK STREET, TURN RIGHT INTO DE VILLIERS STREET, TURN LEFT INTO WANDERES STREET, PROCEED INTO JHB PARK CITY MAIN TAXI RANK.

RETURN TRIP: TURN RIGHT INTO WONDERES STREET, TURN RIGHT INTO DE VILLIERS, TURN RIGHT INTO RISSKIK, PROCEED AND TURN LEFT INTO WOLMARANS STREET, PROCEED AND TURN RIGHT INTO MI SOUTH, TURN RIGHT INTO M2 WEST ROODEPORT, PROCEED INTO MAIN REEF ROAD AND TURN RIGHT INTO ADCOCK STREET AND TURN LEFT INTO LERATONG HOSPITAL MAIN TAXI RANK DURING THE TRIPS, BOTH TO AND FROM THERE ARE DROP OFFS AND LOADS.

7.1.1.5. KRUGERSDORP STATION MAIN TAXI RANK (Origin), JOHANNESBURG PARK CENTRAL TAXI RANK/JACK MINCER (Destination) - GPWRDMKJBTS0602(1000CE1001KS10053948)DEPART FROM KRUGERSDORP STATION MAIN TAXI RANK,TURN RIGHT INTO MARKET STREET, PROCEED AND TURN RIGHT INTO LUIPARD STREET, PROCEED INTO MAIN ROAD, PROCEED AND PASS LUIPARDSVLEI STATION, PROCEED AND TURN RIGHT INTO ONDERKKERS ROAD, PROCEED RIGHT UP TO BRAAMFONTEIN, PROCEED INTO SMITH STREET, TURN RIGHT INTO HARRISON, TURN LEFT INTO DEVILLIERS, TURN LEFT INTO WONDERES AND LEFT INTO JHB PARK CITY MAIN TAXI RANK. BACK THE SAME ROUTE

DURING THE TRIPS, BOTH TO AND FROM THERE ARE DROP OFFS AND PICK-UPS, UP-TO AND AFTER HENDRIEK POTGIETER.

7.1.1.6. SWANNEVILLE (LUSAKA) EXT 2&3 MAIN TAXI RANK (Origin), JOHANNESBURG PARK CITY MAIN TAXI RANK (Destination) - GPWRDMKJBTS0603(1001HF1001KS10053949)DEPART FROM SWANNEVILLE (LUSAKA) EXT 2 AND 3, TURN RIGHT INTO THIRD AVENUE, PROCEED AND TURN LEFT INTO FIRST AVENUE, PROCEED AND TURN RIGHT INTO MAIN REEF ROAD RIGHT THROUGH TO JHB, PROCEED INTO MARKET STREET AND TURN LEFT INTO SOUR STREET, TURN RIGHT INTO BREE STREET AND TURN LEFT INTO RISSIK AND LEFT INTO WANDERES, TURN LEFT INTO THE PARK CITY MAIN TAXI RANK

RETURN TRIP :

FROM JHB PARK CITY MAIN TAXI RANK, TURN RIGHT INTO WANDERERS STREET, TURN RIGHT INTO DE VILIERS, TURN RIGHT INTO RISSIK STREET, PROCEED AND TURN LEFT INTO WOLMARANS STREET, PROCEED AND TURN RIGHT INTO MIGHT INTO M1 SOUTH, PROCEED AND TURN RIGHT INTO M2 WEST, PROCEED AND TURN LEFT INTO MAIN REEF ROAD STRAIGHT RIGHT THROUGH UNTILL YOU TURN LEFT INTO FIRST AVENUE, TURN RIGHT INTO THIRD AVENUE, TURN LEFT INTO THE SWANNEVILLE (LUSAKA) MAIN TAXI RANK EXT 2 AND 3

DURING THE TRIPS, BOTH TO AND FROM THERE ARE DROP OFFS AND PICK-UPS, UP-TO AND AFTER HIGH GATE SHOPPNG CENTER.

7.1.1.7. SWANEVILLE (LUSAKA) TEMPORARY ALLOCATED TAXI RANK AT THE BEGINNING OF SAN PIPER STREET (Origin), JOHANNESBURG PARK CITY MAIN TAXI RANK (Destination) -

ĠPŴRĎMKJBTS0604(1001HF1001KS10053950)DEPART FROM SWÁNEVILLE(LUSAKA) TEMPORARY ALLOCATED TAXI RANK AT THE BEGINNING OF SAN PIPER STREET, PROCEED AND TURN RIGHT INTO GEBA STREET, PROCEED AND TURN RIGHT INTO MAIN REEF ROAD RIGHT THROUGH TO JHB, PROCEED INTO MARKET STREET AND TURN LEFT INTO SAUER STREET, TURN RIGHT INTO BREE STREET AND TURN LEFT INTO RISSIK, TURN RIGHT INTO DE VILLIERS AND LEFT INTO WANDERES, TURN LEFT INTO THE PARK CITY MAIN TAXI RANK

RETURN TRIP :

FROM JHB PARK CITY MAIN TAXI RANK, TURN RIGHT INTO WANDERERS STREET, TURN RIGHT INTO DE VILIERS, TURN RIGHT INTO RISSIK STREET, PROCEED AND TURN LEFT INTO WOLMARANS STREET, PROCEED AND TURN RIGHT INTO M1 SOUTH, PROCEED AND TURN RIGHT INTO M2 WEST, PROCEED AND TURN LEFT INTO MAIN REEF ROAD STRAIGHT RIGHT THROUGH UNTILL YOU TURN LEFT INTO GEBA STREET, TURN LEFT INTO SAN PIPER STREET, PROCEED TO SWANEVILLE (LUSAKA) TEMPORARY ALLOCATED TAXI RANK AT THE BEGINNING OF SAN PIPER STREET.

DURING THE TRIPS, BOTH TO AND FROM THERE ARE DROP OFFS AND PICK-UPS, UP-TO HIGHGATE AND AFTER HIGHGATE ON RETURN TRIPS.

7.1.1.8. SWANEVILLE (LUSAKA) TEMPORARY ALLOCATED TAXI RANK AT THE BEGINNING OF SAN PIPER STREET (Origin), RANDFONTEIN MAIN TAXI RANK (Destination) - GPWRDMKJBTS0608(1001HF1001G510053954)FROM SWANEVILLE MAIN TAXI RANK ROAD PASS EXT 12, ENTER GEBA STREET INTO KAGISO AVENUE, TURN LEFT INTO MAIN REEF ROAD, R41, PROCEED AND TURN RIGHT INTO M13, ALTERNATIVELY STRAIGHT THROUGHT R41 UNTIL YOU ENTER OLD MAIN REEF ROAD, ENTER AZAADVILLE, TURN LEFT INTO TAJ MAHAL, TURN RIGHT INTO AZAADVILE AVE, TURN RIGHT INTO OLD MAIN REEF ROAD, PASS PONGWENI, TURN LEFT INTO MAIN REEF R28, TURN INTO CEMETRY RD, LEFT INTO RAILWAY STREET, TURN RIGHT INTO SUTHERLAND, TURN RIGHT INTO THE STATION MAIN TAXI RANK. RETURN BACK THE SAME ROUTE.

DROP OFF IN AZAADVILLE ON FORWARD TRIP AND PICK UP ON RETURN TRIP.

7.1.1.9. SWANNEVILLE (LUSAKA) EXT 2&3 MAIN TAXI RANK (Origin), RANDFONTEIN STATION MAIN TAXI RANK (Destination) - GPWRDMKJBTS0609(1001HF1001G110053955)FORM SWANNEVILLE (LUSAKA) EXT2 & 3 MAIN TAXI RANK, TURN RIGHT INTO THIRD AVE, TURN LEFT INTO FIRST AVE, TURN LEFT INTO MAIN FEEF RD R41, PROCEED AND TURN LEFT INTO MALGHUM RD, PASS RANDFONTEIN POLICE STATION INTO SUTHERLAND AVE, TURN RIGHT INTO STATION RD INTO MAIN RANK

RETURN ROUTE: FROM THE STATION MAIN RANK TURN LEFT INTPO STATION MAIN RD, ENTER RAILWAY STREET, TURN RIGHT INTO 9TH STREET TURN LEFT INTO MAIN REEF RD R28, TURN RIGHT INTO MAIN REEF RD R41, TURN RIGHT INTO FIRST AVE, TURN RIGHT INTO THIRD AVE AND ENTER THE MAIN RANK

FROM MALGHUM RD DROP OFF ONLY ALONG THE RD ON THE FOWARD TRI, BACK TRIPS PICK-UPS ONLY AS FROM R41

7.1.1.1 SWANNEVILLE (LUSAKA) EXT 2&3 MAIN TAXI RANK (Origin), KRUGERSDORP PRETORIA STREET MAIN TAXI

RANK (Destination) - GPWRDMKJBTS0610(1001HF1001GA00053956)FROM SWANNEVILLE (LUSAKA) MAIN TAXI RANK EXT 2 & 3, TURN RIGHT INTO FIRST AVENUE, PROCEED TO THE T-JUNCTION AND TURN RIGHT INTO R41, TURN LEFT INTO M13, PROCEED TO R28 AND TURN LEFT, TURN RIGHT INTO MONUMENT STREET, TURN RIGHT INTO KRUGER STREET, TURN LEFT INTO COMMISSIONER STREET, TURN RIGHT INTO FOUNTAIN STREET AND ENTER THE KRUGERSDORP PRETORIA STREET MAIN TAXI RANK.

RETURN TRIP

FROM KRUGERSDORP PRETORIA STREET MAIN TAXI RANK, TURN LEFT INTO PRETOIA STREET, TURN RIGHT INTO PARDEKRAAL AVENUE, PROCEED TO M13, TURN RIGHT INTO MAIN REEF RD R41, TURN LEFT INTO FIRST AVE, TURN RIGHT INTO THIRD AVE LEADING TO THE SWANNEVILLE (LUSAKA) MAIN TAXI RANK EXT 2 AND 3

FORWAD PICK UP ALONG THE ROUTE TO KRUGERSDORP, ON RETURN TRIP START PICK UP FROM M13.

7.1.1.1 SWANEVILLE (LUSAKA) TEMPORARY ALLOCATED TAXI RANK AT THE BEGINNING OF SAN PIPER STREET (Origin), LERATONG HOSPITAL MAIN TAXI RANK (Destination) -GPWRDMKJBTS0611(1001HF1001FB00053957)FROM SWANEVILLE (LUSAKA) TEMPORARY ALLOCATED TAXI RANKB AT THE BEGINNING OF SAN PIPER STREET, ENTER SAN PIPER, PASS EXT 12, TURN RIGHT GEBA STREET, TURN RIGHT INTO MAIN REEF RD R41, TURN LEFT INTO ADCOCK, TURN LEFT INTO THE LERATONG HOSPITAL MAIN TAXI RANK

FROM, TURN RIGHT INTO ADCOCK, TURN RIGHT INTO MAIN REEF RD R41, TURN LEFT INTO GEBA TREET, TURN LEFT INTO SAN PIPER AND ENTER THE SWANNEVILLVE (LUSAKA) TEMPORARY ALLOCATED MAIN TAXI RANK AT THE BEGINING LEFT ONTO SWANEVILLE ROAD VIA EXTENSION 12, TURN RIGHT INTO MAIN REEF ROAD R41, TURN LEFT INTO IMPALA ROAD RANK ON THE LEFT SIDE SAME IN RETURN.

PICK UP ON FORWARD TRIP AND RETURN TRIP ALONG THE ROUTE

7.1.1.1 SWANNEVILLE (LUSAKA) EXT 2&3 MAIN TAXI RANK (Origin), LERATONG HOSPITAL MAIN TAXI RANK (Destination) - GPWRDMKJBTS0612(1001HF1001FB00053958)FROM SWANNEVILLE (LUSAKA) MAIN TAXI RANK EXT 2 & 3 , TURN RIGHT INTO 3RD, TURN LEFT INTO 1ST AVE, TURN RIGHT INTO R41 MAIN REEF RD, PASS EXT12, PROCEED TO LERATONG HOSPITAL, TURN LEFT INTO ADCOCK, TURN LEFT INTO LERATONG HOSPITAL MAIN TAXI RANK

RETURN ROUTE,

FROM THE LERATON HOSPITAL MAIN TAXI RANK, TURN RIGHT INTO ADCOCK, TURN RIGHT INTO MAIN REEF R41, PROCEED ALONG R41, TURN LEFT INTO 1ST, TURN RIGHT INTO 3RD AVE AND ENTER ENTER SWANNEVILLE (LUSAKA) MAIN TAXI RANK EXT 2 & 3

FORWARD AND RETURN TRIPS DROP OFFS AND PICK UPS ALONG THE ROUTE

7.1.1.1 SWANEVILLE (LUSAKA) TEMPORARY ALLOCATED TAXI RANK AT THE BEGINNING OF SAN PIPER STREET (Origin), ROODEPOORT AT LAPIES TEMPORARY TAXI RANK IN VAN WYK STREET (Destination) -GPWRDMKJBTS0613(1001HF1001HI10053959)FROM SWANNEVILLE TEMPORARY ALLOCATED TAXI RANK AT THE BEGINNING OF SAN PIPER STREET, PROCEED AND TURN RIGHT INTO GEBA STREET, PASS EXT 12 TURN RIGHT INTO MAIN REEF RD R41, PASS WITPOORTJIE INTO ROODEPOORT, TURN LEFT INTO DURBAN DEEP CROSSING INTO GUSTAV RD, TURN LEFT INTO GOUD, JOIN HADEL STREET, TURN RIGHT INTO PRESIDENT SQUARE STREET, JOIN VAN WYK, ENTER TEMPORARY RANK AT CONER VAN WYK AND GOVERNMENT STREETS,

RETURN

FROM ROODEPOORT AT LAPIES TEMPORARY TAXI RAXI RANK IN VAN WYK STREET TURN RIGHT INTO GOV STREET, TURN RIGHT INTO MARE STREET, TURN LEFT INTO GUSTAV, TURN RIGHT INTO MAIN REEF RD R41, PROCEED ALONG R41, TURN LEFT INTO GEBA STREET, TURN LEFT INTO SAN PIPER AND ENTER SWANNEVILLE TEMPORARY ALLOCATED TAXI RANK AT THE BEGINNING OF SAN PIPER STREET

PICK UPS AND DROP OFFS ON BOTH FORWARD AND RETURN TRIPS ALONG THE ROUTE

7.1.1.1 SWANNEVILLE (LUSAKA) EXT 2&3 MAIN TAXI RANK (Origin), KRUGERSDORP (PRETORIUS STREET) TAXI RANK (Destination) - GPWRDMKJBTS0614(1001HF1000CE00053960)FROM RIETVLEI EXT 1 VIA EXT 2 & 3, TURN RIGHT INTO MAIN REEF ROAD, LEFT INTO K13 TO KRUGERSDORP, PRETORIUS STREET TAXI RANK. SAME IN RETURN

CANCELLED REFER TO ROUTE WRDM0152

7.1.1.1 TSEPISONG LOCATION EXT 1 MAIN TAXI RANK (Origin), BARAGWANATH MAIN TAXI RANK (JOHANNESBURG) (Destination) - GPWRDMKJBTS0615(1001HI1001GE00053962)FROM TSEPISONG LOCATION EXT 1 MAIN TAXI RANK, PROCEED TO EXT 2 MAIN RANK PICK UP POINT, PROCEED INTO IMPALA ROAD RIGHT THROUGH UP TO PROTEA GLEN, TURN LEFT INTO BOULEVARD ROAD, PROCEED TO MDLALOSE ROAD, TURN RIGHT INTO NDABA STREET, TURN LEFT INTO M68, PROCEED RIGHT THROUGH UP TO BARAGWANATH HOSPTAL MAIN TAXI RANK. RETURN USING SAME ROUTE DURING THE TRIPS TO BARAGWANATH HOSPITAL MAIN TAXI RANK THERE IS ONLY OFFLOADING AND PICK-UPS ON RETURN TRIPS ONLY.

7.1.1.1 TSEPISONG LOCATION EXT 1 MAIN TAXI RANK (Origin), JOHANNESBURG (FRAZER STREET) TEMPORARY ALLOCATED STREET (Destination) - GPWRDMKJBTS0616(1001HI1001RY00053963)FROM TSIPISONG LOCATION EXT 1 MAIN TAXI RANK, PROCEED TO EXT 2 MAIN RANK PICK UP POINT, PROCEED AND TURN LEFT INTO TO IMPALA RD, TURN RIGHT INTO MAIN REEF RD, PROCEED PASS ROODEPOORT, PASS ROBERTSVILLE, PASS STORMHILL, PASS HIGH GATE SHOPPING CENTER, PROCEED WITH R41 PASS CRISIS, PAS FORDSBURG, PROCEDD PASS JHB CENTRAL POLICE STATION INTO MARKET STREET, TURN LEFT INTO SOUR STREET, PROCEED AND TURN RIGHT INTO BREE STREET, TURN RIGHT INTO FRAZER STREET, ENTER TEMPORARY ALLOCATED TAXI RANK.

RETURN TRIP, TURN RIGHT INTO JEPPE, TURN RIGHT INTO SAUER STREET, STRAIGHT ALONG QUEEN ELIZABERTH BRIDGE, PROCEED AND TURN LEFT INTO WOLMARANS STREET, PROCEED AND TURN RIGHT INTO MI SOUTH, TURN RIGHT INTO M2 WEST ROODEPORT, PROCEED INTO MAIN REEF ROAD. TURN LEFT INTO IMPALA AND RIGHT INTO TSEPISONG LOCATION EXT 2 PICK UP POINT AND PROCEED TO EXT 1 MAIN TAXI RANK.

ON BACKWARD TRIP PICK UP FROM HIGHGATE, FORWARD TRIP ONLY OFFLOAD FROM HIGHGATE TO JHB

7.1.1.1 TSEPISONG LOCATION EXT 1 MAIN TAXI RANK (Origin), LENASIA MAIN TAXI RANK (Destination) -GPWRDMKJBTS0617(1001HI1001HJ00053964)FROM TSEPISONG LOCATION EXT 1 MAIN TAXI RANK, PROCEED TO EXT 2 MAIN RANK PICK UP POINT, ENTER INTO IMPALA ROAD,PROCEED INTO R558, PASS GREEN VILLAGE AND PROTEA GLEN T-JUCTION, TURN LEFT INTO R559, CROSS POTCH ROAD. TURN LEFT INTO R558 TO LENZ/SYFERFONTEIN. PROCEED ON R558 LENS ROAD, CROSS OVER RAIL LINE AND TURN RIGHT INTO LENASIA DRIVE - INTO THE LENASIA STATION MAIN RANK ON THE LEFT. RETURN BACK THE SAME ROUTE

VARIOUS PICK-UPS AND DROP-OFFS ALONG THE ROAD TO AND FROM

1) AOGPGP0110814 2) HG MATJEKE 6301195572082
13) 5177 RAMASIA STREET, MOHLAKENG,
RANDFONTEIN, 1759 KAGISO JHB BARA
TRANSPORT SERVICES4) not availableNew OL5) 1 x 13 (Seating)6)Gazette Number:WR30 (18 Apr 2012)

7.1.) Proposed List of Routes

7.1.1.) Minibus taxi-type service

- 7.1.1.1. TSEPISONG LOCATION EXT 1 MAIN TAXI RANK (Origin), BARAGWANATH MAIN TAXI RANK (JOHANNESBURG) (Destination) - GPWRDMKJBTS0615(1001HI1001GE00053962)FROM TSEPISONG LOCATION EXT 1 MAIN TAXI RANK, PROCEED TO EXT 2 MAIN RANK PICK UP POINT, PROCEED INTO IMPALA ROAD RIGHT THROUGH UP TO PROTEA GLEN, TURN LEFT INTO BOULEVARD ROAD, PROCEED TO MDLALOSE ROAD, TURN RIGHT INTO NDABA STREET, TURN LEFT INTO M68, PROCEED RIGHT THROUGH UP TO BARAGWANATH HOSPTAL MAIN TAXI RANK. RETURN USING SAME ROUTE DURING THE TRIPS TO BARAGWANATH HOSPITAL MAIN TAXI RANK THERE IS ONLY OFFLOADING AND PICK-UPS ON RETURN TRIPS ONLY.
- 7.1.1.2. TSEPISONG LOCATION EXT 1 MAIN TAXI RANK (Origin), JOHANNESBURG (FRAZER STREET) TEMPORARY ALLOCATED STREET (Destination) - GPWRDMKJBTS0616(1001HI1001RY00053963)FROM TSIPISONG LOCATION EXT 1 MAIN TAXI RANK, PROCEED TO EXT 2 MAIN RANK PICK UP POINT, PROCEED AND TURN LEFT INTO TO IMPALA RD, TURN RIGHT INTO MAIN REEF RD, PROCEED PASS ROODEPOORT, PASS ROBERTSVILLE, PASS STORMHILL, PASS HIGH GATE SHOPPING CENTER, PROCEED WITH R41 PASS CRISIS, PAS FORDSBURG, PROCEDD PASS JHB CENTRAL POLICE STATION INTO MARKET STREET, TURN LEFT INTO SOUR STREET, PROCEED AND TURN RIGHT INTO BREE STREET, TURN RIGHT INTO FRAZER STREET, ENTER TEMPORARY

10

ALLOCATED TAXI RANK.

RETURN TRIP, TURN RIGHT INTO JEPPE, TURN RIGHT INTO SAUER STREET, STRAIGHT ALONG QUEEN ELIZABERTH BRIDGE, PROCEED AND TURN LEFT INTO WOLMARANS STREET, PROCEED AND TURN RIGHT INTO MI SOUTH, TURN RIGHT INTO M2 WEST ROODEPORT, PROCEED INTO MAIN REEF ROAD. TURN LEFT INTO IMPALA AND RIGHT INTO TSEPISONG LOCATION EXT 2 PICK UP POINT AND PROCEED TO EXT 1 MAIN TAXI RANK.

ON BACKWARD TRIP PICK UP FROM HIGHGATE, FORWARD TRIP ONLY OFFLOAD FROM HIGHGATE TO JHB

7.1.1.3. TSEPISONG LOCATION EXT 1 MAIN TAXI RANK (Origin), LENASIA MAIN TAXI RANK (Destination) -GPWRDMKJBTS0617(1001HI1001HJ00053964)FROM TSEPISONG LOCATION EXT 1 MAIN TAXI RANK, PROCEED TO EXT 2 MAIN RANK PICK UP POINT, ENTER INTO IMPALA ROAD,PROCEED INTO R558, PASS GREEN VILLAGE AND PROTEA GLEN T-JUCTION, TURN LEFT INTO R559, CROSS POTCH ROAD. TURN LEFT INTO R558 TO LENZ/SYFERFONTEIN. PROCEED ON R558 LENS ROAD, CROSS OVER RAIL LINE AND TURN RIGHT INTO LENASIA DRIVE - INTO THE LENASIA STATION MAIN RANK ON THE LEFT. RETURN BACK THE SAME ROUTE

VARIOUS PICK-UPS AND DROP-OFFS ALONG THE ROAD TO AND FROM

7.1.1.4. SWANEVILLE (LUSAKA) TEMPORARY ALLOCATED TAXI RANK AT THE BEGINNING OF SAN PIPER STREET (Origin), ROODEPOORT AT LAPIES TEMPORARY TAXI RANK IN VAN WYK STREET (Destination) -GPWRDMKJBTS0613(1001HF1001HI10053959)FROM SWANNEVILLE TEMPORARY ALLOCATED TAXI RANK AT THE BEGINNING OF SAN PIPER STREET, PROCEED AND TURN RIGHT INTO GEBA STREET, PASS EXT 12 TURN RIGHT INTO MAIN REEF RD R41, PASS WITPOORTJIE INTO ROODEPOORT, TURN LEFT INTO DURBAN DEEP CROSSING INTO GUSTAV RD, TURN LEFT INTO GOUD, JOIN HADEL STREET, TURN RIGHT INTO PRESIDENT SQUARE STREET, JOIN VAN WYK, ENTER TEMPORARY RANK AT CONER VAN WYK AND GOVERNMENT STREETS,

RETURN.

FROM ROODEPOORT AT LAPIES TEMPORARY TAXI RAXI RANK IN VAN WYK STREET TURN RIGHT INTO GOV STREET, TURN RIGHT INTO MARE STREET, TURN LEFT INTO GUSTAV, TURN RIGHT INTO MAIN REEF RD R41, PROCEED ALONG R41, TURN LEFT INTO GEBA STREET, TURN LEFT INTO SAN PIPER AND ENTER SWANNEVILLE TEMPORARY ALLOCATED TAXI RANK AT THE BEGINNING OF SAN PIPER STREET

PICK UPS AND DROP OFFS ON BOTH FORWARD AND RETURN TRIPS ALONG THE ROUTE

7.1.1.5. SWANNEVILLE (LUSAKA) EXT 2&3 MAIN TAXI RANK (Origin), KRUGERSDORP (PRETORIUS STREET) TAXI RANK (Destination) - GPWRDMKJBTS0614(1001HF1000CE00053960)FROM RIETVLEI EXT 1 VIA EXT 2 & 3, TURN RIGHT INTO MAIN REEF ROAD, LEFT INTO K13 TO KRUGERSDORP, PRETORIUS STREET TAXI RANK. SAME IN RETURN

CANCELLED REFER TO ROUTE WRDM0152

7.1.1.6. SWANEVILLE (LUSAKA) TEMPORARY ALLOCATED TAXI RANK AT THE BEGINNING OF SAN PIPER STREET (Origin), LERATONG HOSPITAL MAIN TAXI RANK (Destination) -GPWRDMKJBTS0611(1001HF1001FB00053957)FROM SWANEVILLE (LUSAKA) TEMPORARY ALLOCATED TAXI RANKB AT THE BEGINNING OF SAN PIPER STREET, ENTER SAN PIPER, PASS EXT 12, TURN RIGHT GEBA STREET, TURN RIGHT INTO MAIN REEF RD R41, TURN LEFT INTO ADCOCK, TURN LEFT INTO THE LERATONG HOSPITAL MAIN TAXI RANK

FROM, TURN RIGHT INTO ADCOCK, TURN RIGHT INTO MAIN REEF RD R41, TURN LEFT INTO GEBA TREET, TURN LEFT INTO SAN PIPER AND ENTER THE SWANNEVILLVE (LUSAKA) TEMPORARY ALLOCATED MAIN TAXI RANK AT THE BEGINING LEFT ONTO SWANEVILLE ROAD VIA EXTENSION 12, TURN RIGHT INTO MAIN REEF ROAD R41, TURN LEFT INTO

PICK UP ON FORWARD TRIP AND RETURN TRIP ALONG THE ROUTE

IMPALA ROAD RANK ON THE LEFT SIDE SAME IN RETURN.

7.1.1.7. SWANNEVILLE (LUSAKA) EXT 2&3 MAIN TAXI RANK (Origin), LERATONG HOSPITAL MAIN TAXI RANK (Destination) - GPWRDMKJBTS0612(1001HF1001FB00053958)FROM SWANNEVILLE (LUSAKA) MAIN TAXI RANK EXT 2 & 3 , TURN RIGHT INTO 3RD, TURN LEFT INTO 1ST AVE, TURN RIGHT INTO R41 MAIN REEF RD, PASS EXT12, PROCEED TO LERATONG HOSPITAL, TURN LEFT INTO ADCOCK, TURN LEFT INTO LERATONG HOSPITAL MAIN TAXI RANK RETURN ROUTE,

FROM THE LERATON HOSPITAL MAIN TAXI RANK, TURN RIGHT INTO ADCOCK, TURN RIGHT INTO MAIN REEF R41, PROCEED ALONG R41, TURN LEFT INTO 1ST, TURN RIGHT INTO 3RD AVE AND ENTER ENTER SWANNEVILLE (LUSAKA) MAIN TAXI RANK EXT 2 & 3

FORWARD AND RETURN TRIPS DROP OFFS AND PICK UPS ALONG THE ROUTE

7.1.1.8. SWANNEVILLE (LUSAKA) EXT 2&3 MAIN TAXI RANK (Origin), RANDFONTEIN STATION MAIN TAXI RANK (Destination) - GPWRDMKJBTS0609(1001HF1001G110053955)FORM SWANNEVILLE (LUSAKA) EXT2 & 3 MAIN TAXI RANK, TURN RIGHT INTO THIRD AVE, TURN LEFT INTO FIRST AVE, TURN LEFT INTO MAIN FEEF RD R41, PROCEED AND TURN LEFT INTO MALGHUM RD, PASS RANDFONTEIN POLICE STATION INTO SUTHERLAND AVE, TURN RIGHT INTO STATION RD INTO MAIN RANK

RETURN ROUTE: FROM THE STATION MAIN RANK TURN LEFT INTPO STATION MAIN RD, ENTER RAILWAY STREET, TURN RIGHT INTO 9TH STREET TURN LEFT INTO MAIN REEF RD R28, TURN RIGHT INTO MAIN REEF RD R41, TURN RIGHT INTO FIRST AVE, TURN RIGHT INTO THIRD AVE AND ENTER THE MAIN RANK

FROM MALGHUM RD DROP OFF ONLY ALONG THE RD ON THE FOWARD TRI, BACK TRIPS PICK-UPS ONLY AS FROM R41

7.1.1.9. SWANNEVILLE (LUSAKA) EXT 2&3 MAIN TAXI RANK (Origin), KRUGERSDORP PRETORIA STREET MAIN TAXI RANK (Destination) - GPWRDMKJBTS0610(1001HF1001GA00053956)FROM SWANNEVILLE (LUSAKA) MAIN TAXI RANK EXT 2 & 3, TURN RIGHT INTO FIRST AVENUE, PROCEED TO THE T-JUNCTION AND TURN RIGHT INTO R41, TURN LEFT INTO M13, PROCEED TO R28 AND TURN LEFT, TURN RIGHT INTO MONUMENT STREET, TURN RIGHT INTO KRUGER STREET, TURN LEFT INTO COMMISSIONER STREET, TURN RIGHT INTO FOUNTAIN STREET AND ENTER THE KRUGERSDORP PRETORIA STREET MAIN TAXI RANK.

RETURN TRIP

FROM KRUGERSDORP PRETORIA STREET MAIN TAXI RANK, TURN LEFT INTO PRETOIA STREET, TURN RIGHT INTO PARDEKRAAL AVENUE, PROCEED TO M13, TURN RIGHT INTO MAIN REEF RD R41, TURN LEFT INTO FIRST AVE, TURN RIGHT INTO THIRD AVE LEADING TO THE SWANNEVILLE (LUSAKA) MAIN TAXI RANK EXT 2 AND 3

FORWAD PICK UP ALONG THE ROUTE TO KRUGERSDORP, ON RETURN TRIP START PICK UP FROM M13.

- 7.1.1.1 LERATONG HOSPITAL MAIN TAXI RANK (Origin), LENASIA STATION MAIN TAXI RANK (Destination) -GPWRDMKJBTS0607(1001FB1001HJ10053953)DEPART FROM LERATONG MAIN TAXI RANK, TURN RIGHT INTO ADCOCK ROAD, ENTER INTO IMPALA ROAD,PROCEED INTO R558, PASS GREEN VILLAGE AND PROTEA GLEN T-JUCTION, TURN LEFT INTO R559, CROSS POTCH ROAD. TURN LEFT INTO R558 TO LENZ/SYFERFONTEIN. PROCEED ON R558 LENS ROAD, CROSS OVER RAIL LINE AND TURN RIGHT INTO LENASIA DRIVE - INTO THE LENASIA STATION MAIN RANK ON THE LEFT. VARIOUS PICK-UPS AND DROP-OFFS ALONG THE ROAD TO AND FROM
- 7.1.1.1 SWANEVILLE (LUSAKA) TEMPORARY ALLOCATED TAXI RANK AT THE BEGINNING OF SAN PIPER STREET (Origin), RANDFONTEIN MAIN TAXI RANK (Destination) - GPWRDMKJBTS0608(1001HF1001G510053954)FROM SWANEVILLE MAIN TAXI RANK ROAD PASS EXT 12, ENTER GEBA STREET INTO KAGISO AVENUE, TURN LEFT INTO MAIN REEF ROAD, R41, PROCEED AND TURN RIGHT INTO M13, ALTERNATIVELY STRAIGHT THROUGHT R41 UNTIL YOU ENTER OLD MAIN REEF ROAD, ENTER AZAADVILLE, TURN LEFT INTO TAJ MAHAL, TURN RIGHT INTO AZAADVILE AVE, TURN RIGHT INTO OLD MAIN REEF ROAD, PASS PONGWENI, TURN LEFT INTO MAIN REEF R28, TURN INTO CEMETRY RD, LEFT INTO RAILWAY STREET, TURN RIGHT INTO SUTHERLAND, TURN RIGHT INTO THE STATION MAIN TAXI RANK. RETURN BACK THE SAME ROUTE.

DROP OFF IN AZAADVILLE ON FORWARD TRIP AND PICK UP ON RETURN TRIP.

7.1.1.1 SWANEVILLE (LUSAKA) TEMPORARY ALLOCATED TAXI RANK AT THE BEGINNING OF SAN PIPER STREET (Origin), JOHANNESBURG PARK CITY MAIN TAXI RANK (Destination) -GPWRDMKJBTS0604(1001HF1001KS10053950)DEPART FROM SWANEVILLE(LUSAKA) TEMPORARY ALLOCATED TAXI RANK AT THE BEGINNING OF SAN PIPER STREET,PROCEED AND TURN RIGHT INTO GEBA STREET, PROCEED AND TURN RIGHT INTO MAIN REEF ROAD RIGHT THROUGH TO JHB, PROCEED INTO MARKET STREET AND TURN LEFT INTO SAUER STREET, TURN RIGHT INTO BREE STREET AND TURN LEFT INTO RISSIK, TURN RIGHT INTO DE VILLIERS AND LEFT INTO WANDERES, TURN LEFT INTO THE PARK CITY MAIN TAXI RANK

RETURN TRIP :

FROM JHB PARK CITY MAIN TAXI RANK, TURN RIGHT INTO WANDERERS STREET, TURN RIGHT INTO DE VILIERS, TURN RIGHT INTO RISSIK STREET, PROCEED AND TURN LEFT INTO WOLMARANS STREET, PROCEED AND TURN RIGHT INTO M1 SOUTH, PROCEED AND TURN RIGHT INTO M2 WEST, PROCEED AND TURN LEFT INTO MAIN REEF ROAD STRAIGHT RIGHT THROUGH UNTILL YOU TURN LEFT INTO GEBA STREET, TURN LEFT INTO SAN PIPER STREET, PROCEED TO SWANEVILLE (LUSAKA) TEMPORARY ALLOCATED TAXI RANK AT THE BEGINNING OF SAN PIPER STREET.

DURING THE TRIPS, BOTH TO AND FROM THERE ARE DROP OFFS AND PICK-UPS, UP-TO HIGHGATE AND AFTER HIGHGATE ON RETURN TRIPS.

7.1.1.1 KRUGERSDORP STATION MAIN TAXI RANK (Origin), JOHANNESBURG PARK CENTRAL TAXI RANK/JACK MINCER (Destination) - GPWRDMKJBTS0602(1000CE1001KS10053948)DEPART FROM KRUGERSDORP STATION MAIN TAXI RANK,TURN RIGHT INTO MARKET STREET, PROCEED AND TURN RIGHT INTO LUIPARD STREET, PROCEED INTO MAIN ROAD, PROCEED AND PASS LUIPARDSVLEI STATION, PROCEED AND TURN RIGHT INTO ONDERKKERS ROAD, PROCEED RIGHT UP TO BRAAMFONTEIN, PROCEED INTO SMITH STREET, TURN RIGHT INTO HARRISON, TURN LEFT INTO DEVILLIERS, TURN LEFT INTO WONDERES AND LEFT INTO JHB PARK CITY MAIN TAXI RANK. BACK THE SAME ROUTE

DURING THE TRIPS, BOTH TO AND FROM THERE ARE DROP OFFS AND PICK-UPS, UP-TO AND AFTER HENDRIEK POTGIETER.

7.1.1.1 SWANEVILLE (LUSAKA) TEMPORARY ALLOCATED TAXI RANK AT THE BEGINNING OF SAN PIPER STREET (Origin), BARAGWANATH MAIN TAXI RANK (JOHANNESBURG) (Destination) -GPWRDMKJBTS0606(1001HF1001GE10053952)DEPART FROM SWANNEVILLE (LUSAKA) TEMPORARY ALLOCATED TAXI RANK AT THE BEGINNING OF SAN PIPER STREET, PROCEED AND TURN RIGHT INTO MAIN REEF ROAD, PRCEED AND TURN LEFT INTO IMPALA ROAD RIGHT THROUGH UP TO PROTEA GLEN, TURN LEFT INTO BOULEVARD ROAD, PROCEED TO MDLALOSE ROAD, TURN RIGHT INTO INDABA DRIVE, TURN LEFT INTO M68, PROCEED RIGHT THROUGH UP TO BARAGWANATH HOSPTAL MAIN TAXI RANK. RETURN USING SAME ROUTE DURING THE TRIPS TO BARAGWANATH HOSPITAL MAIN TAXI RANK THERE IS ONLY OFFLOADING AND PICK-UPS ON RETURN TRIPS ONLY.

7.1.1.1 LERATONG HOSPITAL MAIN TAXI RANK (Origin), JOHANNESBURG PARK CITY MAIN TAXI RANK (Destination) -GPWRDMKJBTS0601(1001H91001KS10053947)DEPART FROM LERATONG HOSPITAL MAIN TAXI RANK, TURN RIGHT INTO ADCOCK STREET, PROCEED TO THE INTERCECTION AND TURN LEFT INTO MAIN REEF ROAD, PROCEED PASS ROODEPOORT, PASS ROBERTSVILLE, PASS STORMHILL, PASS HIGH GATE SHOPPING CENTER, PROCEED WITH R41 PASS CRISIS, PAS FORDSBURG, PROCEED PASS JHB CENTRAL POLICE STATION INTO MARKET STREET, TURN LEFT INTO SOUR STREET, PROCEED AND TURN RIGHT INTO BREE STREE, PROCEED AND TURN LEFT INTO RISSIK STREET, TURN RIGHT INTO DE VILLIERS STREET, TURN LEFT INTO WANDERES STREET, PROCEED INTO JHB PARK CITY MAIN TAXI RANK.

RETURN TRIP: TURN RIGHT INTO WONDERES STREET, TURN RIGHT INTO DE VILLIERS, TURN RIGHT INTO RISSKIK, PROCEED AND TURN LEFT INTO WOLMARANS STREET, PROCEED AND TURN RIGHT INTO MI SOUTH, TURN RIGHT INTO M2 WEST ROODEPORT, PROCEED INTO MAIN REEF ROAD AND TURN RIGHT INTO ADCOCK STREET AND TURN LEFT INTO LERATONG HOSPITAL MAIN TAXI RANK DURING THE TRIPS, BOTH TO AND FROM THERE ARE DROP OFFS AND LOADS.

7.1.1.1 SWANNEVILLE (LUSAKA) EXT 2&3 MAIN TAXI RANK (Origin), JOHANNESBURG PARK CITY MAIN TAXI RANK (Destination) - GPWRDMKJBTS0603(1001HF1001KS10053949)DEPART FROM SWANNEVILLE (LUSAKA) EXT 2 AND 3, TURN RIGHT INTO THIRD AVENUE, PROCEED AND TURN LEFT INTO FIRST AVENUE, PROCEED AND TURN RIGHT INTO MAIN REEF ROAD RIGHT THROUGH TO JHB, PROCEED INTO MARKET STREET AND TURN LEFT INTO SOUR STREET, TURN RIGHT INTO BREE STREET AND TURN LEFT INTO RISSIK AND LEFT INTO WANDERES, TURN LEFT INTO THE PARK CITY MAIN TAXI RANK

RETURN TRIP :

FROM JHB PARK CITY MAIN TAXI RANK, TURN RIGHT INTO WANDERERS STREET, TURN RIGHT INTO DE VILIERS, TURN RIGHT INTO RISSIK STREET, PROCEED AND TURN LEFT INTO WOLMARANS STREET, PROCEED AND TURN RIGHT INTO MIGHT INTO M1 SOUTH, PROCEED AND TURN RIGHT INTO M2 WEST, PROCEED AND TURN LEFT INTO MAIN REEF ROAD STRAIGHT RIGHT THROUGH UNTILL YOU TURN LEFT INTO FIRST AVENUE, TURN RIGHT INTO THIRD AVENUE, TURN LEFT INTO THE SWANNEVILLE (LUSAKA) MAIN TAXI RANK EXT 2 AND 3

DURING THE TRIPS, BOTH TO AND FROM THERE ARE DROP OFFS AND PICK-UPS, UP-TO AND AFTER HIGH GATE SHOPPNG CENTER.

7.1.1.1 LERATONG HOSPITAL MAIN TAXI RANK (Origin), BARAGWANATH MAIN TAXI RANK (JOHANNESBURG) (Destination) - GPWRDMKJBTS0605(1001FB1001GE10053951)DEPART FROM LERATONG HOSPITAL MAIN TAXI RANK, TURN RIGHT INTO ADCOCK ROAD, PROCEED INTO IMPALA ROAD RIGHT THROUGH UP TO PROTEA GLEN, TURN LEFT BOULEVARD ROAD, PROCEED TO MDLALOSE ROAD, TURN RIGHT INTO NDABA STREET, TURN LEFT INTO M68, PROCEED RIGHT THROUGH UP TO BARAGWANATH HOSPTAL MAIN TAXI RANK. RETURN USING SAME ROUTE DURING THE TRIPS TO BARAGWANATH HOSPITAL MAIN TAXI RANK THERE IS ONLY OFFLOADING AND PICK-UPS ON RETURN TRIPS ONLY.

1) AOGPGP0110821 1	2) HG MATJEKE 6301195572082	3) 5177 RAMASIA STREET, MOHLAKENG, RANDFONTEIN, 1759 KAGISO JHB BARA TRANSPORT SERVICES
4) not available 6)	New OL	5) 1 x 13 (Seating) Gazette Number: WR30 (18 Apr 2012)

7.1.) Proposed List of Routes

7.1.1.) Minibus taxi-type service

7.1.1.1 SWANEVILLE (LUSAKA) TEMPORARY ALLOCATED TAXI RANK AT THE BEGINNING OF SAN PIPER STREET (Origin), BARAGWANATH MAIN TAXI RANK (JOHANNESBURG) (Destination) -GPWRDMKJBTS0606(1001HF1001GE10053952)DEPART FROM SWANNEVILLE (LUSAKA) TEMPORARY ALLOCATED TAXI RANK AT THE BEGINNING OF SAN PIPER STREET, PROCEED AND TURN RIGHT INTO MAIN REEF ROAD, PRCEED AND TURN LEFT INTO IMPALA ROAD RIGHT THROUGH UP TO PROTEA GLEN, TURN LEFT INTO BOULEVARD ROAD, PROCEED TO MDLALOSE ROAD, TURN RIGHT INTO INDABA DRIVE, TURN LEFT INTO M68, PROCEED RIGHT THROUGH UP TO BARAGWANATH HOSPTAL MAIN TAXI RANK. RETURN USING SAME ROUTE DURING THE TRIPS TO BARAGWANATH HOSPITAL MAIN TAXI RANK THERE IS ONLY OFFLOADING AND PICK-UPS ON RETURN TRIPS ONLY.

- 7.1.1.2. LERATONG HOSPITAL MAIN TAXI RANK (Origin), LENASIA STATION MAIN TAXI RANK (Destination) -GPWRDMKJBTS0607(1001FB1001HJ10053953)DEPART FROM LERATONG MAIN TAXI RANK, TURN RIGHT INTO ADCOCK ROAD, ENTER INTO IMPALA ROAD,PROCEED INTO R558, PASS GREEN VILLAGE AND PROTEA GLEN T-JUCTION, TURN LEFT INTO R559, CROSS POTCH ROAD. TURN LEFT INTO R558 TO LENZ/SYFERFONTEIN. PROCEED ON R558 LENS ROAD, CROSS OVER RAIL LINE AND TURN RIGHT INTO LENASIA DRIVE - INTO THE LENASIA STATION MAIN RANK ON THE LEFT. VARIOUS PICK-UPS AND DROP-OFFS ALONG THE ROAD TO AND FROM
- 7.1.1.3. KRUGERSDORP STATION MAIN TAXI RANK (Origin), JOHANNESBURG PARK CENTRAL TAXI RANK/JACK MINCER (Destination) - GPWRDMKJBTS0602(1000CE1001KS10053948)DEPART FROM KRUGERSDORP STATION MAIN TAXI RANK, TURN RIGHT INTO MARKET STREET, PROCEED AND TURN RIGHT INTO LUIPARD STREET, PROCEED INTO MAIN ROAD, PROCEED AND PASS LUIPARDSVLEI STATION, PROCEED AND TURN RIGHT INTO ONDERKKERS ROAD, PROCEED RIGHT UP TO BRAAMFONTEIN, PROCEED INTO SMITH STREET, TURN RIGHT INTO HARRISON, TURN LEFT INTO DEVILLIERS, TURN LEFT INTO WONDERES AND LEFT INTO JHB PARK CITY MAIN TAXI RANK, BACK THE SAME ROUTE

DURING THE TRIPS, BOTH TO AND FROM THERE ARE DROP OFFS AND PICK-UPS, UP-TO AND AFTER HENDRIEK POTGIETER.

7.1.1.4. SWANNEVILLE (LUSAKA) EXT 2&3 MAIN TAXI RANK (Origin), JOHANNESBURG PARK CITY MAIN TAXI RANK (Destination) - GPWRDMKJBTS0603(1001HF1001KS10053949)DEPART FROM SWANNEVILLE (LUSAKA) EXT 2 AND 3, TURN RIGHT INTO THIRD AVENUE, PROCEED AND TURN LEFT INTO FIRST AVENUE, PROCEED AND TURN RIGHT INTO MAIN REEF ROAD RIGHT THROUGH TO JHB, PROCEED INTO MARKET STREET AND TURN LEFT INTO SOUR STREET, TURN RIGHT INTO BREE STREET AND TURN LEFT INTO RISSIK AND LEFT INTO WANDERES, TURN LEFT INTO THE PARK CITY MAIN TAXI RANK

RETURN TRIP :

FROM JHB PARK CITY MAIN TAXI RANK, TURN RIGHT INTO WANDERERS STREET, TURN RIGHT INTO DE VILIERS, TURN RIGHT INTO RISSIK STREET, PROCEED AND TURN LEFT INTO WOLMARANS STREET, PROCEED AND TURN RIGHT INTO M1 SOUTH, PROCEED AND TURN RIGHT INTO M2 WEST, PROCEED AND

TURN LEFT INTO MAIN REEF ROAD STRAIGHT RIGHT THROUGH UNTILL YOU TURN LEFT INTO FIRST AVENUE, TURN RIGHT INTO THIRD AVENUE, TURN LEFT INTO THE SWANNEVILLE (LUSAKA) MAIN TAXI RANK EXT 2 AND

DURING THE TRIPS, BOTH TO AND FROM THERE ARE DROP OFFS AND PICK-UPS, UP-TO AND AFTER HIGH GATE SHOPPNG CENTER.

7.1.1.5. SWANEVILLE (LUSAKA) TEMPORARY ALLOCATED TAXI RANK AT THE BEGINNING OF SAN PIPER STREET (Origin), JOHANNESBURG PARK CITY MAIN TAXI RANK (Destination) -GPWRDMKJBTS0604(1001HF1001KS10053950)DEPART FROM SWANEVILLE(LUSAKA) TEMPORARY ALLOCATED TAXI RANK AT THE BEGINNING OF SAN PIPER STREET,PROCEED AND TURN RIGHT INTO GEBA STREET, PROCEED AND TURN RIGHT INTO MAIN REEF ROAD RIGHT THROUGH TO JHB, PROCEED INTO MARKET STREET AND TURN LEFT INTO SAUER STREET, TURN RIGHT INTO BREE STREET AND TURN LEFT INTO RISSIK, TURN RIGHT INTO DE VILLIERS AND LEFT INTO WANDERES, TURN LEFT INTO THE PARK CITY MAIN TAXI RANK

RETURN TRIP :

FROM JHB PARK CITY MAIN TAXI RANK, TURN RIGHT INTO WANDERERS STREET, TURN RIGHT INTO DE VILIERS, TURN RIGHT INTO RISSIK STREET, PROCEED AND TURN LEFT INTO WOLMARANS STREET, PROCEED AND TURN RIGHT INTO M1 SOUTH, PROCEED AND TURN RIGHT INTO M2 WEST, PROCEED AND TURN LEFT INTO MAIN REEF ROAD STRAIGHT RIGHT THROUGH UNTILL YOU TURN LEFT INTO GEBA STREET, TURN LEFT INTO SAN PIPER STREET,PROCEED TO SWANEVILLE (LUSAKA) TEMPORARY ALLOCATED TAXI RANK AT THE BEGINNING OF SAN PIPER STREET.

DURING THE TRIPS, BOTH TO AND FROM THERE ARE DROP OFFS AND PICK-UPS, UP-TO HIGHGATE AND AFTER HIGHGATE ON RETURN TRIPS.

- 7.1.1.6. LERATONG HOSPITAL MAIN TAXI RANK (Origin), BARAGWANATH MAIN TAXI RANK (JOHANNESBURG) (Destination) - GPWRDMKJBTS0605(1001FB1001GE10053951)DEPART FROM LERATONG HOSPITAL MAIN TAXI RANK, TURN RIGHT INTO ADCOCK ROAD, PROCEED INTO IMPALA ROAD RIGHT THROUGH UP TO PROTEA GLEN, TURN LEFT BOULEVARD ROAD, PROCEED TO MDLALOSE ROAD, TURN RIGHT INTO NDABA STREET, TURN LEFT INTO M68, PROCEED RIGHT THROUGH UP TO BARAGWANATH HOSPTAL MAIN TAXI RANK. RETURN USING SAME ROUTE DURING THE TRIPS TO BARAGWANATH HOSPITAL MAIN TAXI RANK THERE IS ONLY OFFLOADING AND PICK-UPS ON RETURN TRIPS ONLY.
- 7.1.1.7. SWANEVILLE (LUSAKA) TEMPORARY ALLOCATED TAXI RANK AT THE BEGINNING OF SAN PIPER STREET (Origin), RANDFONTEIN MAIN TAXI RANK (Destination) - GPWRDMKJBTS0608(1001HF1001G510053954)FROM SWANEVILLE MAIN TAXI RANK ROAD PASS EXT 12, ENTER GEBA STREET INTO KAGISO AVENUE, TURN LEFT INTO MAIN REEF ROAD, R41, PROCEED AND TURN RIGHT INTO M13, ALTERNATIVELY STRAIGHT THROUGHT R41 UNTIL YOU ENTER OLD MAIN REEF ROAD, ENTER AZAADVILLE, TURN LEFT INTO TAJ MAHAL, TURN RIGHT INTO AZAADVILE AVE, TURN RIGHT INTO OLD MAIN REEF ROAD, PASS PONGWENI, TURN LEFT INTO MAIN REEF R28, TURN INTO CEMETRY RD, LEFT INTO RAILWAY STREET, TURN RIGHT INTO SUTHERLAND, TURN RIGHT INTO THE STATION MAIN TAXI RANK. RETURN BACK THE SAME ROUTE.

DROP OFF IN AZAADVILLE ON FORWARD TRIP AND PICK UP ON RETURN TRIP.

7.1.1.8. SWANNEVILLE (LUSAKA) EXT 2&3 MAIN TAXI RANK (Origin), RANDFONTEIN STATION MAIN TAXI RANK (Destination) - GPWRDMKJBTS0609(1001HF1001G110053955)FORM SWANNEVILLE (LUSAKA) EXT2 & 3 MAIN TAXI RANK, TURN RIGHT INTO THIRD AVE, TURN LEFT INTO FIRST AVE, TURN LEFT INTO MAIN FEEF RD R41, PROCEED AND TURN LEFT INTO MALGHUM RD, PASS RANDFONTEIN POLICE STATION INTO SUTHERLAND AVE, TURN RIGHT INTO STATION RD INTO MAIN RANK

RETURN ROUTE: FROM THE STATION MAIN RANK TURN LEFT INTPO STATION MAIN RD, ENTER RAILWAY STREET, TURN RIGHT INTO 9TH STREET TURN LEFT INTO MAIN REEF RD R28, TURN RIGHT INTO MAIN REEF RD R41, TURN RIGHT INTO FIRST AVE, TURN RIGHT INTO THIRD AVE AND ENTER THE MAIN RANK

FROM MALGHUM RD DROP OFF ONLY ALONG THE RD ON THE FOWARD TRI, BACK TRIPS PICK-UPS ONLY AS FROM R41

7.1.1.9. SWANNEVILLE (LUSAKA) EXT 2&3 MAIN TAXI RANK (Origin), KRUGERSDORP PRETORIA STREET MAIN TAXI RANK (Destination) - GPWRDMKJBTS0610(1001HF1001GA00053956)FROM SWANNEVILLE (LUSAKA) MAIN TAXI RANK EXT 2 & 3, TURN RIGHT INTO FIRST AVENUE, PROCEED TO THE T-JUNCTION AND TURN RIGHT INTO R41, TURN LEFT INTO M13, PROCEED TO R28 AND TURN LEFT, TURN RIGHT INTO MONUMENT STREET, TURN RIGHT INTO KRUGER STREET, TURN LEFT INTO COMMISSIONER STREET, TURN RIGHT INTO FOUNTAIN STREET AND ENTER THE KRUGERSDORP PRETORIA STREET MAIN TAXI RANK.

RETURN TRIP

FROM KRUGERSDORP PRETORIA STREET MAIN TAXI RANK, TURN LEFT INTO PRETOIA STREET, TURN RIGHT INTO PARDEKRAAL AVENUE, PROCEED TO M13, TURN RIGHT INTO MAIN REEF RD R41, TURN LEFT INTO FIRST AVE, TURN RIGHT INTO THIRD AVE LEADING TO THE SWANNEVILLE (LUSAKA) MAIN TAXI RANK EXT 2 AND 3

FORWAD PICK UP ALONG THE ROUTE TO KRUGERSDORP, ON RETURN TRIP START PICK UP FROM M13.

7.1.1.1 SWANEVILLE (LUSAKA) TEMPORARY ALLOCATED TAXI RANK AT THE BEGINNING OF SAN PIPER STREET (Origin), LERATONG HOSPITAL MAIN TAXI RANK (Destination) -GPWRDMKJBTS0611(1001HF1001FB00053957)FROM SWANEVILLE (LUSAKA) TEMPORARY ALLOCATED TAXI RANKB AT THE BEGINNING OF SAN PIPER STREET, ENTER SAN PIPER, PASS EXT 12, TURN RIGHT GEBA STREET, TURN RIGHT INTO MAIN REEF RD R41, TURN LEFT INTO ADCOCK, TURN LEFT INTO THE LERATONG HOSPITAL MAIN TAXI RANK

FROM, TURN RIGHT INTO ADCOCK, TURN RIGHT INTO MAIN REEF RD R41, TURN LEFT INTO GEBA TREET, TURN LEFT INTO SAN PIPER AND ENTER THE SWANNEVILLVE (LUSAKA) TEMPORARY ALLOCATED MAIN TAXI RANK AT THE BEGINING LEFT ONTO SWANEVILLE ROAD VIA EXTENSION 12, TURN RIGHT INTO MAIN REEF ROAD R41, TURN LEFT INTO IMPALA ROAD RANK ON THE LEFT SIDE SAME IN RETURN.

PICK UP ON FORWARD TRIP AND RETURN TRIP ALONG THE ROUTE

7.1.1.1 SWANNEVILLE (LUSAKA) EXT 2&3 MAIN TAXI RANK (Origin), LERATONG HOSPITAL MAIN TAXI RANK (Destination) - GPWRDMKJBTS0612(1001HF1001FB00053958)FROM SWANNEVILLE (LUSAKA) MAIN TAXI RANK EXT 2 & 3 , TURN RIGHT INTO 3RD, TURN LEFT INTO 1ST AVE, TURN RIGHT INTO R41 MAIN REEF RD, PASS EXT12, PROCEED TO LERATONG HOSPITAL, TURN LEFT INTO ADCOCK, TURN LEFT INTO LERATONG HOSPITAL MAIN TAXI RANK

RETURN ROUTE,

FROM THE LERATON HOSPITAL MAIN TAXI RANK, TURN RIGHT INTO ADCOCK, TURN RIGHT INTO MAIN REEF R41, PROCEED ALONG R41, TURN LEFT INTO 1ST, TURN RIGHT INTO 3RD AVE AND ENTER ENTER SWANNEVILLE (LUSAKA) MAIN TAXI RANK EXT 2 & 3

FORWARD AND RETURN TRIPS DROP OFFS AND PICK UPS ALONG THE ROUTE

7.1.1.1 SWANEVILLE (LUSAKA) TEMPORARY ALLOCATED TAXI RANK AT THE BEGINNING OF SAN PIPER STREET (Origin), ROODEPOORT AT LAPIES TEMPORARY TAXI RANK IN VAN WYK STREET (Destination) -GPWRDMKJBTS0613(1001HF1001HI10053959)FROM SWANNEVILLE TEMPORARY ALLOCATED TAXI RANK AT THE BEGINNING OF SAN PIPER STREET, PROCEED AND TURN RIGHT INTO GEBA STREET, PASS EXT 12 TURN RIGHT INTO MAIN REEF RD R41, PASS WITPOORTJIE INTO ROODEPOORT, TURN LEFT INTO DURBAN DEEP CROSSING INTO GUSTAV RD, TURN LEFT INTO GOUD, JOIN HADEL STREET, TURN RIGHT INTO PRESIDENT SQUARE STREET, JOIN VAN WYK, ENTER TEMPORARY RANK AT CONER VAN WYK AND GOVERNMENT STREETS,

RETURN,

FROM ROODEPOORT AT LAPIES TEMPORARY TAXI RAXI RANK IN VAN WYK STREET TURN RIGHT INTO GOV STREET, TURN RIGHT INTO MARE STREET, TURN LEFT INTO GUSTAV, TURN RIGHT INTO MAIN REEF RD R41, PROCEED ALONG R41, TURN LEFT INTO GEBA STREET, TURN LEFT INTO SAN PIPER AND ENTER SWANNEVILLE TEMPORARY ALLOCATED TAXI RANK AT THE BEGINNING OF SAN PIPER STREET

PICK UPS AND DROP OFFS ON BOTH FORWARD AND RETURN TRIPS ALONG THE ROUTE

7.1.1.1 SWANNEVILLE (LUSAKA) EXT 2&3 MAIN TAXI RANK (Origin), KRUGERSDORP (PRETORIUS STREET) TAXI RANK (Destination) - GPWRDMKJBTS0614(1001HF1000CE00053960)FROM RIETVLEI EXT 1 VIA EXT 2 & 3, TURN RIGHT INTO MAIN REEF ROAD, LEFT INTO K13 TO KRUGERSDORP, PRETORIUS STREET TAXI RANK. SAME IN RETURN

CANCELLED REFER TO ROUTE WRDM0152

7.1.1.1 TSEPISONG LOCATION EXT 1 MAIN TAXI RANK (Origin), BARAGWANATH MAIN TAXI RANK (JOHANNESBURG) (Destination) - GPWRDMKJBTS0615(1001HI1001GE00053962)FROM TSEPISONG LOCATION EXT 1 MAIN TAXI RANK, PROCEED TO EXT 2 MAIN RANK PICK UP POINT, PROCEED INTO IMPALA ROAD RIGHT THROUGH UP TO PROTEA GLEN, TURN LEFT INTO BOULEVARD ROAD, PROCEED TO MDLALOSE ROAD, TURN RIGHT INTO NDABA STREET, TURN LEFT INTO M68, PROCEED RIGHT THROUGH UP TO BARAGWANATH HOSPTAL MAIN TAXI RANK. RETURN USING SAME ROUTE DURING THE TRIPS TO BARAGWANATH HOSPITAL MAIN TAXI RANK THERE IS ONLY OFFLOADING AND PICK-UPS ON RETURN TRIPS ONLY.

7.1.1.1 TSEPISONG LOCATION EXT 1 MAIN TAXI RANK (Origin), JOHANNESBURG (FRAZER STREET) TEMPORARY ALLOCATED STREET (Destination) - GPWRDMKJBTS0616(1001HI1001RY00053963)FROM TSIPISONG LOCATION EXT 1 MAIN TAXI RANK, PROCEED TO EXT 2 MAIN RANK PICK UP POINT, PROCEED AND TURN LEFT INTO TO IMPALA RD, TURN RIGHT INTO MAIN REEF RD, PROCEED PASS ROODEPOORT, PASS ROBERTSVILLE, PASS STORMHILL, PASS HIGH GATE SHOPPING CENTER, PROCEED WITH R41 PASS CRISIS, PAS FORDSBURG, PROCEDD PASS JHB CENTRAL POLICE STATION INTO MARKET STREET, TURN LEFT INTO SOUR STREET, PROCEED AND TURN RIGHT INTO BREE STREET, TURN RIGHT INTO FRAZER STREET, ENTER TEMPORARY ALLOCATED TAXI RANK.

RETURN TRIP, TURN RIGHT INTO JEPPE, TURN RIGHT INTO SAUER STREET, STRAIGHT ALONG QUEEN ELIZABERTH BRIDGE, PROCEED AND TURN LEFT INTO WOLMARANS STREET, PROCEED AND TURN RIGHT INTO MI SOUTH, TURN RIGHT INTO M2 WEST ROODEPORT, PROCEED INTO MAIN REEF ROAD. TURN LEFT INTO IMPALA AND RIGHT INTO TSEPISONG LOCATION EXT 2 PICK UP POINT AND PROCEED TO EXT 1 MAIN TAXI RANK.

ON BACKWARD TRIP PICK UP FROM HIGHGATE, FORWARD TRIP ONLY OFFLOAD FROM HIGHGATE TO JHB

7.1.1.1 TSEPISONG LOCATION EXT 1 MAIN TAXI RANK (Origin), LENASIA MAIN TAXI RANK (Destination) -GPWRDMKJBTS0617(1001HI1001HJ00053964)FROM TSEPISONG LOCATION EXT 1 MAIN TAXI RANK, PROCEED TO EXT 2 MAIN RANK PICK UP POINT, ENTER INTO IMPALA ROAD, PROCEED INTO R558, PASS GREEN VILLAGE AND PROTEA GLEN T-JUCTION, TURN LEFT INTO R559, CROSS POTCH ROAD. TURN LEFT INTO R558 TO LENZ/SYFERFONTEIN. PROCEED ON R558 LENS ROAD, CROSS OVER RAIL LINE AND TURN RIGHT INTO LENASIA DRIVE - INTO THE LENASIA STATION MAIN RANK ON THE LEFT. RETURN BACK THE SAME ROUTE

VARIOUS PICK-UPS AND DROP-OFFS ALONG THE ROAD TO AND FROM

7.1.1.1 LERATONG HOSPITAL MAIN TAXI RANK (Origin), JOHANNESBURG PARK CITY MAIN TAXI RANK (Destination) -GPWRDMKJBTS0601(1001H91001KS10053947)DEPART FROM LERATONG HOSPITAL MAIN TAXI RANK, TURN RIGHT INTO ADCOCK STREET, PROCEED TO THE INTERCECTION AND TURN LEFT INTO MAIN REEF ROAD, PROCEED PASS ROODEPOORT, PASS ROBERTSVILLE, PASS STORMHILL, PASS HIGH GATE SHOPPING CENTER, PROCEED WITH R41 PASS CRISIS, PAS FORDSBURG, PROCEDD PASS JHB CENTRAL POLICE STATION INTO MARKET STREET, TURN LEFT INTO SOUR STREET, PROCEED AND TURN RIGHT INTO BREE STREE, PROCEED AND TURN LEFT INTO RISSIK STREET, TURN RIGHT INTO DE VILLIERS STREET, TURN LEFT INTO WANDERES STREET, PROCEED INTO JHB PARK CITY MAIN TAXI RANK.

RETURN TRIP: TURN RIGHT INTO WONDERES STREET, TURN RIGHT INTO DE VILLIERS, TURN RIGHT INTO RISSKIK, PROCEED AND TURN LEFT INTO WOLMARANS STREET, PROCEED AND TURN RIGHT INTO MI SOUTH, TURN RIGHT INTO M2 WEST ROODEPORT, PROCEED INTO MAIN REEF ROAD AND TURN RIGHT INTO ADCOCK STREET AND TURN LEFT INTO LERATONG HOSPITAL MAIN TAXI RANK DURING THE TRIPS, BOTH TO AND FROM THERE ARE DROP OFFS AND LOADS.

3) 13 PANYAPANYA STR, BEKKERSDAL,

Gazette Number: WR30 (18 Apr 2012)

TRANSPORT SERVICES

5) 1 x 13 (Seating)

BEKKERSDAL, 1779 GREATER WESTONARIA

- 1) AOGPGP0110106 2) CA NDAVA 5809125239086 4
- 4) not available New OL
- 6)
- 7.1.) Proposed List of Routes
- 7.1.1.) Minibus taxi-type service
- 7.1.1.1. BEKKERSDAL MAIN TAXI RANK KHOMO-EA-HLABA (Origin), POORTJIE MAIN TAXI RANK (Destination) -GPWRDMGWTS0516(1000141001H000050380)FROM BEKKERSDAL MAIN RANK KHOMO-EA-HLABA STREET, LOAD, TURN LEFT INTO R28, PROCEED PAST SIMUNYE SETTLEMENT, PROCEED PASS FOUR WAY STOP, PROCEED ALONG R28 TO ENGEN GARAGE, DROP OFF AND PICK UP, THEN PROCEED STRAIGHT ALONG A ROAD LEADING TO VEREENIGING THEN TURN LEFT INTO A ROAD LEADING TO POORTJIE TAXI RANK, DROP OFF AND LOAD AND RETURN THE SAME ROUTE.
- 7.1.1.2. WESTONARIA MAIN TAXI RANK (DAVIES STREET) (Origin), WESTERN AREAS MINE MAIN TAXI RANK (Destination) - GPWRDMGWTS0508(1000141001GV00050381)FROM WESTONARIA DAVIES STREET RANK, LOAD, PROCEED INTO PRESIDENT STREET, PROCEED INTO VAN RIEBECK STREET, PROCEED INTO NEPTUNUS STREET, THEN TURN RIGHT INTO R28, PROCEED AND TURN LEFT INTO N12, THEN TURN RIGHT INTO A PRIVATE ROAD LEADING STRAIGHT TO WESTERN AREAS MINE TAXI RANK, DROP OFF AND LOAD AND RETURN THE SAME ROUTE.
- 7.1.1.3. BEKKERSDAL MAIN TAXI RANK KHOMO-EA-HLABA (Origin), LEEUDOORN MINE TAXI RANK (Destination) -GPWRDMGWTS0533(1000141001GY00050382)FROM BEKKERSDAL MAIN RANK, LOAD, TURN LEFT INTO KHOMO-EA-HLABA STREET, PROCEED AND TURN LEFT INTO R28, THEN TURN RIGHT INTO N12, TURN LEFT INTO PRIVATE ROAD PASSING GLENHARVIE, THEN TURN RIGHT INTO LEEUDORN MINE TAXI RANK, DROP OFF AND LOAD. AND RETURN SAME ROUTE
- 7.1.1.4. BEKKERSDAL MAIN TAXI RANK KHOMO-EA-HLABA (Origin), LIBANON MINE TAXI RANK (Destination) -GPWRDMGWTS0534(1000141001GZ00050383)FROM BEKEKRSDAL MAIN RANK, LOAD, TURN LEFT INTO KHOMO-EA-HLABA STREET, PROCEED AND TURN LEFT INTO R28, TURN RIGHT INTO VANDERBIJL STREET, TURN LEFT AND PROCEED OVER RAILWAY LINE, TURN RIGHT INTO BRIDGES STREET, THEN PROCEED STRAIGHT TO LIBANON MINE TAXI RANK, DROP OFF AND LOAD RETURN USING SAME ROUTE BACK TO BEKKERSDAL
- 7.1.1.5. BEKKERSDAL MAIN TAXI RANK KHOMO-EA-HLABA (Origin), KLOOF MINE TAXI RANK (Destination) -GWRDMGWTS0536(1000141001GX00050384)FROM BEKKERSDAL MAIN RANK, LOAD, TURN LEFT INTO KHOMO-EA-HLABA STREET, PROCEED AND TURN LEFT INTO R28, TURN RIGHT INTO N12, THEN TURN LEFT INTO ROAD PASSING GLENHARVIE, THEN TURN LEFT INTO PRIVATE ROAD LEADING STRAIGHT TO KLOOF MINE TAXI RANK, DROP OFF AND LOAD AND RETURN BACK SAME ROUTE
- 7.1.1.6. BEKKERSDAL MAIN TAXI RANK KHOMO-EA-HLABA (Origin), CARLETONVILLE MAIN TAXI RANK (Destination) -GPWRDMGWTS0535(10001410000M10050385)FROM BEKKERSDAL MAIN RANK, LOAD, TURN LEFT INTO KHOMO-EA-HLABA STREET, PROCEED AND TURN LEFT INTO R28, PROCEED TILL FOUR-WAY STOP (JHB-POTCH), TURN RIGHT INTO N12 WEST, PROCEED AND TURN RIGHT INTO R501, PROCEED UNTIL FOUR-WAY STOP, TURN RIGHT INTO ADNEW STREET, PROCEED OVER RAILWAY LINE INTO AGATE STREET, PROCEED ACROSS ANNAN ROAD, PROCEED INTO ONXY AVENUE, THEN TURN LEFT INTO CARLETONVILLE TAXI RANK, DROP OFF AND LOAD AND BACK THE SAME ROUTE
- 7.1.1.7. BEKKERSDAL MAIN TAXI RANK KHOMO-EA-HLABA (Origin), ELISBURG MINE TAXI RANK (Destination) -GPWRDMGWTS0537(1000141001GW00050386)FROM BEKKERSDAL MAIN RANK, LOAD, TURN LEFT INTO KHOMO-EA-HLABA STREET, PROCEED AND TURN LEFT INTO R28,TURN RIGHT INTO N12, PROCEED STRAIGHT UNTIL TURNING RIGHT INTO ROAD PASSING HILLSHAVEN, TURN LEFT INTO ROAD LEADING TO ELISBURG MINE TAXI RANK, DROP OFF AND LOAD AND RETURN BACK TO BEKKERSDAL PASS WESTONARIA
- 7.1.1.8. BEKKERSDAL MAIN TAXI RANK KHOMO-EA-HLABA (Origin), VENTERSPOST AND TOWNSHIP PICK UP POINT NEXT TO POST OFFICE (Destination) - GPWRDMGWTS0532(1000141001H100050387)FROM BEKKERSDAL MAIN RANK, LOAD, TURN LEFT INTO KHOMO-EA-HLABA STREET, PROCEED STRAIGHT AND PASS THE R28, TURN RIGHT INTO A ROAD LEADING TO VENTERSPOST, PROCEED AND DROP OFF AT STOP SIGN, TURN RIGHT INTO VENTERSPOST PRIVATE ROAD, PROCEED AND ENTER VENTERSPOST TOWNSHIP TEMPORARY TAXI RANK NEXT TO POST OFFICE, DROP OFF AND LOAD. RETURN BACK THE SAME ROUTE

- 7.1.1.9. BEKKERSDAL MAIN TAXI RANK KHOMO-EA-HLABA (Origin), LERATON HOSPITAL TAXI RANK (Destination) -GPWRDMGWTS0531(1000141001H910050388)FROM BEKKERSDAL MAIN RANK, LOAD, TURN LEFT INTO KHOMO-EA-HLABA STREET, TURN LEFT INTO PANYA-PANYA STREET, PROCEED TO THE NORTH WEST EXIT, TURN RIGHT INTO THE ROAD BETWEEN R28 & R558, THEN STRAIGHT AND TURN LEFT INTO R559. THEN STRAIGHT AND PASS A FOURWAY STOP, AND LEFT INTO LERATONG HOSPITAL MAIN TAXI RANK, DROP OFF AND LOAD. AND RETURN SAME ROUTE
- 7.1.1.1 BEKKERSDAL MAIN TAXI RANK KHOMO-EA-HLABA (Origin), COOKE 1, 2,3 & DOORNKOP MINE TAXI RANK (Destination) - GPWRDMGWTS0530(1000141001HA10050389)FROM BEKKERSDAL MAIN RANK, LOAD, TURN LEFT INTO KHOMO-EA-HLABA STREET, TURN LEFT INTO PANYA-PANYA STREET, THEN PROCEED TOWARDS THE NORTH-WEST, EXIT INTO THE ROAD BETWEEN R28 & R559, THEN TURN RIGHT INTO COOKE 2 MINE RANK, DROP OFF AND LOAD, PROCEED TO COOKE 3 MINE RANK, DROP OFF AND LOAD, PROCEED TO COOKE 1 MINE RANK, DROP OFF AND LOAD, RETURN BACK TO R559, PROCEED AND TURN LEFT INTO R558, PROCEED AND RETURN THE SAME ROUTE TO BEKKERSDAL
- 7.1.1.1 BEKKERSDAL MAIN TAXI RANK KHOMO-EA-HLABA (Origin), LENASIA & BARA MAIN TAXI RANK (STATRADE ROUTE MALL) (Destination) - GPWRDMGWTS0521(1000141001H200050390)FROM BEKKERSDAL MAIN RANK, RIGHT INTO KHOMO-EA-HLABA STREET, LOAD, THEN TURN LEFT INTO R28, THEN TURN LEFT INTO N12 LEADING TO JOHANNESBURG, THEN TURN RIGHT INTO R558 LEADING TO LENASIA, THEN TURN LEFT AND PROCEED OVER THE RAILWAY CROSSING, PROCEED TO MAIN RANK TRADE ROUTE MALL, DROP OFF, THEN BACK TO N12 LEADING TO JOHANNESBURG, THEN TURN LEFT INTO OLD POTCHEFSTROOM ROAD, STRAIGHT, PASS PROTEA GARDENS MALL, DROP OFF, PROCEED TO MOROKA POLICE STATION, DROP OFF ALONG THE ROAD, PROCEED TO PIMVILLE, DROP OFF, PROCEED TO BARAGWANATH TAXI RANK, DROP OFF AND LOAD AND RETURN THE SAME ROUTE.
- 7.1.1.1 BEKKERSDAL MAIN TAXI RANK KHOMO-EA-HLABA (Origin), WESTERN AREAS MINE MAIN TAXI RANK (Destination) - GPWRDMGWTS0517(1000141001GV00050391)FROM BEKKERSDAL MAIN RANK KHOMO-EA-HLABA STREET, LOAD,TURN LEFT INTO R28 PROCEED, PROCEED PAST SIMUNYE SETTLEMENT, PROCEED TO FOUR WAY STOP, DROP OFF AND LOAD THEN TURN LEFT INTO N12, THEN TURN RIGHT INTO A PRIVATE ROAD LEADING STRAIGHT TO WESTERN AREAS MINE TAXI RANK, DROP OFF AND LOAD AND RETURN THE SAME ROUTE
- 7.1.1.1 BEKKERSDAL MAIN TAXI RANK KHOMO-EA-HLABA (Origin), WESTONARIA MAIN TAXI RANK (EDWARD STREET) (Destination) - GPWRDMGWTS0505(1000141001GU00050392)FROM BEKKERSDAL MAIN TAXI RANK, LOAD, TURN RIGHT INTO KHOMO-EA-HLABA STREET, PROCEED AND TURN LEFT INTO R28, PROCEED AND TURN RIGHT INTO VAN DER BEIJL STREET. DROP OFF AND PICK UP, PROCEED TO GRINAKER, DROP OFF AND PICK UP, THEN TURN LEFT TO RAILWAY CROSSING, THEN TURN RIGHT INTO INDUSTRIAL AREA INTO DARFCALL STREET, PROCEED AND TURN LEFT INTO EDWARD AVENUE, PROCEED AND TURN RIGHT INTO THE WESTONARIA EDWARD STREET TAXI RANK. DROP OFF AND LOAD.

RETURN THE SAM EROUTE

ALTERNATIVELY: FROM R28, DROP OFF AT REAKAGA ROAD, PROCEED AND TURN BACK INTO EDWARD STREET, PROCEED ON EDWARD AND DROP OFF ALONG THE ROAD, PROCEED UNTIL YOU EBTER THE WESTONARION EDWARD STREET TAXI RANK

- 7.1.1.1 BEKKERSDAL MAIN TAXI RANK KHOMO-EA-HLABA (Origin), CARLETONVILLE MAIN TAXI RANK (Destination) -GPWRDMGWTS0529(10001410000M10050393)FROM BEKKERSDAL TAXI RANK ON KHOMO-EA-HLABA STREET, LOAD, TURN LEFT INTO R28, PROCEED PAST SIMUNYE SETTLEMENT UNTIL FOURWAY STOP (JOHANNESBURG-POTCHEFSTROOM). TURN RIGHT INTO N12 WEST, PROCEED AND TURN RIGHT INTO R501, PROCEED TO COROBRICK, DROP OFF, PROCEED TO EAST-DRIEFONTEIN ROAD, DROP OFF, PROCEED TO WEST-DRIEFONTEIN ROAD, DROP OFF, PROCEED TO FOURWAY STOP, TURN RIGHT INTO AGNEW ROAD, PROCEED OVER RAILWAY LINE INTO AGATE STREET, PROCEED PASS ANNAN ROAD, THEN TURN INTO ONXY AVENUE, AND THEN TURN LEFT INTO CARLETONVILLE TAXI RANK, DROP OFF AND LOAD AND BACK THE SAME ROUTE
- 7.1.1.1 BEKKERSDAL MAIN TAXI RANK KHOMO-EA-HLABA (Origin), JOHANNESBURG WANDERES MAIN RANK (Destination) - GPWRDMGWTS0524(1000141001H600050394)FROM BEKKERSDAL TAXI RANK, LOAD, PROCEED INTO KHOMO-EA-HLABA STREET, PROCEED PASS BEKKERSDAL WEST CLINIC UNTIL STOP SIGN, TURN RIGHT

INTO R28. AT THE FOUR-WAY STOP, TURN LEFT INTO N12, PROCEED PASS ZUURBEKOM GARAGE, DROP OFF AND PICK UP, PROCEED TO LENZ N12 ROBOT, DROP OFF ALONG THE ROAD, PROCEED PASS THE SOWETO TURN-OFF, PROCEED ON N12, TURN LEFT INTO M2 EAST AND THEN TURN INTO RISSIK STREET. TURN RIGHT INTO BREE STREET AND THEN TURN LEFT INTO WANDERERS STREET, PROCEED AND ENTER WANDERES TAXI RANK. DROP OFF AND LOAD AND BACK THE SAME ROUTE.

- 7.1.1.1 BEKKERSDAL MAIN TAXI RANK KHOMO-EA-HLABA (Origin), MACHAENENG TAXI RANK (Destination) -GPWRDMGWTS0547(1000141001H800050395)FROM BEKKERSDAL TAXI RANK, LOAD, TURN LEFT INTO KHOMO-EA-HLABA STREET, PROCEED AND TURN LEFT INTO R28 TO VEREENIGING, PROCEED AND PASS THE JHB-POTCH FOUR-WAY STOP. PROCEED ON R28 AND TURN LEFT INTO GOLDEN HIGHWAY, AND TURN RIGHT INTO EVATON. COLLECT HAWKERS FROM THE FOLLOWING ADDRESS – 293 AVENDAL RD, 276 BATES ROAD, 293 WEST ROAD, 380 AVONDAL ROAD, 277 AVONDAL RD BACK THE SAME ROUTE
- 7.1.1.1 WESTONARIA MAIN TAXI RANK (FORGES STREET) (Origin), RANDFONTEIN STATION MAIN TAXI RANK (Destination) - GPWRDMGWTS0501(1001GT1001G110050397)FROM WESTONARIA FORBES STREET MAIN TAXI RANK, LOAD, PROCEED INTO FORBES STREET, PROCEED INTO BOTHA STREET, PROCEED TO EDWARD STREET, PROCEED INTO R28, DROP-OFF AND LOAD NEXT TO SEGAETSHO ROAD, PROCEED TO NGQONYELA STREET, DROP -OFF AND PICK UP, PROCEED TO FOUR WAYS STOP, DROP OFF, PROCEED TO RANDFONTEIN MAIN REEF ROAD AND THEN TURN LEFT INTO TWEEDE STREET, TURN RIGHT INTO VILLAGE STREET, DROP OFF, PROCEED TO SUTHERLAND STREET, TURN RIGHT INTO RANDFONTEIN STATION MAIN TAXI RANK, DROP OFF AND LOAD. RETURN THE SAME ROUTE
- 7.1.1.1 BEKKERSDAL MAIN TAXI RANK KHOMO-EA-HLABA (Origin), RANDFONTEIN STATION MAIN TAXI RANK (Destination) - GPWRDMGWTS0525(1000141001G110050398)FROM KHOMO-EA-HLABA STREET, LOAD, TURN RIGHT INTO R28 TO RANDFONTEIN, PROCEED TO PELZVALLEY ROAD, DROP OFF AND PICK UP ALONG THE ROAD, PROCEED TO SEGAETSHO ROAD, DROP OFF AND PICK UP, PROCEED TO NGOONYELA STREET, DROP OFF AND PICK UP, PROCEED TO FOUR WAY STOP, DROP OFF, PROCEED TO RANDFONTEIN MAIN REEF ROAD, TURN LEFT INTO TWEEDE STREET, AND TURN RIGHT INTO VILLAGE STREET, DROP OFF, PROCEED TO SUTHERLAND STREET, TURN LEFT AND ENTER RANDFONTEIN STATION MAIN TAXI RANK, DROP OFF AND LOAD AND RETURN SAME ROUTE.
- 7.1.1.1 WESTONARIA MAIN TAXI RANK (DAVIES STREET) (Origin), LEEUDOORN MINE TAXI RANK (Destination) -GPWRDMGWTS0512(1000VO1001GY00050399)FROM WESTONARIA DAVIES STREET MAIN RANK, LOAD, TURN LEFT INTO PRESIDENT STEIN STREET, PROCEED AND TURN RIGHT INTO VAN BIEBEEK STREET, TURN RIGHT INTO JAN BLIGNAUT ROAD, PROCEED AND JOIN N12 LEADING TO POTCEFSTROOM, THEN TURN LEFT INTO A PRIVATE ROAD, DROP OFF AND LOAD, PROCEED PASS GLENHARVIE, THEN TURN RIGHT INTO A PRIVATE ROAD LEADING TO LEEUDORN MINE TAXI RANK, DROP OFF AND LOAD AND RETURN THE SAME ROUTE
- 7.1.1.2 WESTONARIA MAIN TAXI RANK (DAVIES STREET) (Origin), POORTJIE MAIN TAXI RANK (Destination) -GPWRDMGWTS0515(1000VO1001H000050400)FROM WESTONARIA DAVIES STREET RANK, LOAD, PROCEED INTO PRESIDENT STREET, PROCEED INTO NEPTUNUS STREET, THEN TURN RIGHT INTO R28, PROCEED PASS FOUR WAY STOP, ALONG R28 DROP OFF, PROCEED TO ENGEN GARAGE DROP OFF AND PICK UP, PROCEED TO JACHFONTEIN, DROP OFF AND PICK UP, PROCEED AND TURN LEFT INTO A ROAD LEADING TO POORTJIE MAIN RANK, DROP OFF AND LOAD AND RETURN THE SAME ROUTE
- 7.1.1.2 BEKKERSDAL MAIN TAXI RANK KHOMO-EA-HLABA (Origin), WESTERN AREAS MINE MAIN TAXI RANK (Destination) - GPWRDMGWTS0538(1000VO1001GV00050401)FROM BEKKERSDAL MAIN TAXI RANK, LOAD, TURN LEFT INTO KHOMO-EA-HLABA STREET, TURN LEFT INTO R28, PROCEED PAST SIMUNYE SETTLEMENT, TURN LEFT INTO N12, THEN TURN RIGHT INTO PRIVATE ROAD LEADING TO WESTERN AREAS MINE TAXI RANK, DROP OFF AND LOAD. AND RETURN THE SAME ROUTE
- 7.1.1.2 WESTONARIA MAIN TAXI RANK (DAVIES STREET) (Origin), ELISBURG MINE TAXI RANK (Destination) -GPWRDMGWTS0509(1000VO1001GW00050402)FROM WESTONARIA DAVIES STREET RANK, LOAD, PROCEED INTO PRESIDENT STREET, PROCEED INTO VAN RIEBEECK STREET, PROCEED INTO NEPTUNUS STREET, THEN TURN RIGHT INTO R28, PROCEED PASS FOUR WAY STOP, DROP OFF AND PICK UP ALONG R28, PROCEED INTO R28 ROAD LEADING TO VEREENIGING, THEN TURN RIGHT INTO A PRIVATE ROAD PASSING HILLSHAVEN, DROP OFF AND PICK UP, THEN PROCEED INTO D1520 ROAD, TURN LEFT INTO A PRIVATE ROAD LEADING TO ELISBURG MINE TAXI RANK. DROP OFF AND LOAD AND RETURN THE SAME ROUTE.
- 7.1.1.2 WESTONARIA MAIN TAXI RANK (DAVIES STREET) (Origin), LENASIA & BARA STATION MAIN TAXI RANK (TRADE ROUTE MALL) (Destination) GPWRDMGWTS0522(1000VO1001H300050403)FROM WESTONARIA DAVIES

3

STREET RANK, LOAD, PROCEED INTO PRESIDENT STREET, PROCEED INTO VAN RIEBEECK STREET, PROCEED INTO NEPUTUNUS STREET, TURN RIGHT INTO R28, THEN LEFT INTO N12, PROCEED TO ZUURBEKOM GARAGE, DROP OFF AND LOAD, PROCEED INTO R558, LEADING TO LENASIA, PROCEED OVER THE RAILWAY CROSSING, PROCEED TO TRADE ROUTE MALL MAIN RANK, DROP OFF BACK, RETURN BACK TO N12 LEADING TO JOHANNESBURG, THEN TURN LEFT INTO OLD POTCHEFSTROOM ROAD, PROCEED TO PROTEA GARDEN MALL, DROP OFF, PROCEED TO MOROKA POLICE STATION, DROP OFF ALONG THE ROAD, PROCEED TO BARAGWANATH TAXI RANK, DROP OFF AND LOAD.

AND RETURN THE SAME ROUTE

- 7.1.1.2 WESTONARIA MAIN TAXI RANK (DAVIES STREET) (Origin), KLOOF MINE TAXI RANK (Destination) -GPWRDMGWTS0510(1000VO1001GX00050404)FROM WESTONARIA DAVIES STREET TAXI RANK, LOAD, TURN LEFT INTO PRESIDENT STYN STREET, TURN RIGHT INTO VAN RIEBEECK STREET, TURN RIGHT INTO JAN BLIGNAUT STREET, THEN TURN RIGHT INTO N12 LEADING TO POTCHEFSTROOM, THEN TURN LEFT INTO A PRIVATE ROAD, DROP OFF AND PICK UP, TURN LEFT INTO BURNSKLOOF DRIVE, DROP OFF NEXT TO TOTAL GARAGE, PROCEED AND TURN LEFT INTO WATERKLOOF STREET, PROCEED PASS FOURWAY STOP, TURN RIGHT INTO BLOMSKLOOF DRIVE, PROCEED AND DROP OFF, AND PICK UP AT SPAR, PROCEED AND TURN RIGHT INTO BLOMSKLOOF STREET, DROP OFF, PROCEED AND TURN LEFT INTO PROTEA AVENUE, DROP OFF, TURN BACK AT PINE STREET AND RETURN ALONG PROTEA AVENUE, TURN LEFT INTO GLENHARVIE ROAD, PROCEED PASS KLOOF MINE MAIN OFFICES, PROCEED AND TURN LEFT INTO KLOOF OLD POST OFFICES, PROCEED AND TURN RIGHT INTO THE MINE MAIN GATE, PROCEED INTO THE MINE TAXI RANK, DROP OFF AND LOAD.RETURN THE SAME ROUTE
- 7.1.1.2 WESTONARIA MAIN TAXI RANK (EDWARD STREET) (Origin), COOKE 3 MINE TAXI RANK (Destination) -GPWRDMGWTS0527(1001GU1001HB10050405)FROM WESTONARIA EDWARD STREET MAIN TAXI RANK, LOAD, TURN RIGHT FORBES STREET, PROCEED AND TURN LEFT INTO VAN REEBIEK STREET, TURN LEFT INTO NEPTUNUS STREET, TURN RIGHT INTO R28, TURN LEFT INTO N12, PROCEED PASS SIMUNYE EXT 4, TURN LEFT INTO COOK SECTION PRIVATE RD, PROCEED ACROSS RAILWAY LINE, PROCEED AND ENTER COOK 3 MINE TAXI RANK, DROP OFF AND LOAD. RETURN THE SAME ROUTE
- 7.1.1.2 WESTONARIA MAIN TAXI RANK (DAVIES STREET) (Origin), VENTERSPOST AND TOWNSHIP PICK UP POINT NEXT TO POST OFFICE (Destination) - GPWRDMGWTS0520(1001GU1001H100050406)FROM WESTONARIA FORBES RANK, LOAD, TURN LEFT INTO FORBES STREET, THEN LEFT INTO CONDRINGTON STREET, THEN RIGHT OVER THE RAILWAY CROSSING, PROCEED AND TURN LEFT INTO VANDERBIJL STREET, PROCEED STRAIGHT TO VENTERPOST MINE, DROP OFF AND LOAD, THEN PROCEED TO VENTERPOST TOWNSHIP, DROP OFF AND LOAD. AND RETURN THE SAME ROUTE.
- 7.1.1.2 WESTONARIA MAIN TAXI RANK (DAVIES STREET) (Origin), RANDFONTEIN STATION MAIN TAXI RANK (Destination) - GPWRDMGWTS0526(1001GT1001G110050407)FROM FORBES STREET TAXI RANK, LOAD, PROCEED INTO FORBES STREET, PROCEED INTO BOTHA STREET, PROCEED UP TO EDWARDS STREET, TURN RIGHT INTO R28, PROCEED TO PEZVALLEY ROAD, DROP OFF, PROCEED TO SEGAETSHO ROAD DROP OFF, PROCEED TO NGQONYELA STREET, DROP OFF, PROCEED TO FOUR-WAY STOP, DROP OFF, PROCEED TO MAIN REEF ROAD IN RANDFONTEIN, TURN LEFT INTO TWEEDE STREET, TURN RIGHT INTO VILLAGE STREET, DROP OFF, PROCEED TO SUTHERLAND STREET, TURN LEFT INTO RANDFONTEIN STATION TAXI RANK, DROP OFF AND LOAD AND RETURN THE SAME ROUTE.
- 7.1.1.2 BEKKERSDAL MAIN TAXI RANK KHOMO-EA-HLABA (Origin), LEEUDOORN MINE TAXI RANK (Destination) -GPWRDMGWTS0511(1001H51001GY00051613)FROM BEKKERSDAL MAIN TAXI RANK, LOAD, TURN RIGHT INTO KHOMO-EA-HLABA STREET, PROCEED TO R28 ROAD, TURN LEFT INTO R28, THEN TURN RIGHT INTO N12, LEADING TO POTCHEFSTROOM, THEN TURN LEFT INTO A PRIVATE ROAD, DROP OFF AND LOAD, PROCEED PASS GLENHARVIE, THEN TURN RIGHT INTO A PRIVATE ROAD LEADING TO LEEUDORN MINE TAXI RANK DROP OFF AND LOAD AND RETURN THE SAME ROUTE.
- 7.1.1.2 WESTONARIA MAIN TAXI RANK (DAVIES STREET) (Origin), LIBANON MINE TAXI RANK (Destination) -GPWRDMGWTS0514(1000VO1001GZ00051614)FROM WESTONARIA DAVIES STREET TAXI RANK, LOAD, TURN LEFT INTO PRESIDENT STYN STREET, TURN RIGHT INTO BOTHA STREET WHICH JOINS BRIDGES STREET, THEN PROCEED STRAIGHT TO LIBANON MINE TAXI RANK. DROP OFF AND LOAD. AND RETURN THE SAME ROUTE
- 7.1.1.3 WESTONARIA MAIN TAXI RANK (DAVIES STREET) (Origin), CARLETONVILLE MAIN TAXI RANK (Destination) -GPWRDMGWTS0528(1000VO10000M10051617)FROM DAVIES STREET TAXI RANK, LOAD, PROCEED INTO ALLEN STREET, TURN RIGHT INTO BOTHA STREET, TURN LEFT INTO LIBANON GOLD MINE PRIVATE ROAD, THEN TURN RIGHT INTO N12 (JOHANNESBURG-POTCHEFSTROOM ROAD), THEN TURN RIGHT INTO R501, PROCEED PASS COROBRICK, DROP OFF, PROCEED TO EAST-DRIEFONTEIN ROAD, DROP OFF, PROCEED TO

WEST-DRIEFONTEIN ROAD, DROP OFF, PROCEED TO FOUR WAY STOP, TURN INTO AGNEW STREET, PROCEED OVER RAILWAY LINE INTO AGATE STREET PROCEED PASS ANNAN ROAD, THEN TURN INTO ONYX AVENUE, THEN TURN LEFT INTO CARLETONVILLE TAXI RANK, DROP OFF AND LOAD. AND BACK SAME ROUTE.

- 7.1.1.3 BEKKERSDAL MAIN TAXI RANK KHOMO-EA-HLABA (Origin), LIBANON MINE TAXI RANK (Destination) -GPWRDMGWTS0513(1001H51001GZ00050376)FROM BEKEKRSDAL MAIN RANK, LOAD, TURN LEFT INTO KHOMO-EA-HLABA STREET, PROCEED TO R28 ROAD, TURN LEFT INTO R28, TURN RIGHT INTO VANDERBIJL STREET, TURN LEFT AND PROCEED OVER THE RAIL-WAY CROSSING THEN TURN RIGHT AND LEFT THEN PROCEED STRAIGHT AND TURN RIGHT INTO BRIDGES STREET, PROCEED STRAIGHT TO LIBANON MINE TAXI RANK, DROP OFF AND LOAD RETURN USING SAME ROUTE BACK TO BEKKERSDAL
- 7.1.1.3 BEKKERSDAL MAIN TAXI RANK KHOMO-EA-HLABA (Origin), POORTJIE MAIN TAXI RANK (Destination) -GWRDMGWTS0539(1001H51001H000050377)FROM BEKKERSDAL KHOMO-EA-HLABA TAXI RANK, LOAD, TURN LEFT INTO KHOMO-EA-HLABA STREET, PROCEED AND TURN LEFT INTO R28, PROCEED PASS FOURWAY STOP (JHB-POTCH), PROCEED ON R28 AND ENTER POORTJIE MAIN TAXI RANK, DROP OFF AND LOAD AND BACK USING SAME ROUTE TO BEKKERSDAL VIA WESTONARIA
- 7.1.1.3 BEKKERSDAL MAIN TAXI RANK KHOMO-EA-HLABA (Origin), KLOOF MINE TAXI RANK (Destination) -GPWRDMGWTS0519(1001H51001GX00050378)FROM BEKKERSDAL MAIN RANK INTO KHOMO-EA-HLABA STREET, LOAD, TURN LEFT INTO R28, PROCEED PAST SIMUNYE SETTLEMENT INTO FOURWAY STOP, THEN TURN RIGHT INTO N12, PROCEED TILL PROTEA, DROP OFF AND LOAD ALONG THE ROAD, PROCEED TILL LIBANON PRIVATE ROAD, DROP OFF AND PICK UP ALONG THE ROAD, PROCEED AND TURN LEFT INTO GLENHARVIE PRIVATE ROAD, PROCEED AND TURN LEFT INTO BARNSKLOOF DRIVE, DROP OFF AND PICK UP NEXT TO TOTAL GARAGE, PROCEED AND DROP OFF ALONG THE ROAD TILL STOP SIGN, THEN TURN LEFT INTO WATERSKLOOF STREET, PROCEED PASSING FOUR-WAY STOP, TURN RIGHT INTO BLOMSKLOOF STREET, DROP OFF AND PICK UP AT SPAR, PROCEED AND TURN RIGHT INTO DEVILLIERS KLOOF STREET. DROP OFF AND PICK UP TILL T-JUNCTION, TURN LEFT INTO PROTEA STREET, PROCEED AND DROP OFF/PICK UP TILL PINE STREET AND RETURN THE SAME ROUTE, TURN LEFT INTO GLENHARVIE/KLOOF PRIVATE ROAD, PROCEED PASS KLOOF MINE OFFICES, DROP OFF AND PICK UP ALONG THE ROAD, PROCEED TO THREE WAY STOP AND TURN LEFT INTO KLOOF MINE TAXI RANK, DROP OFF AND LOAD AND BACK THE SAME ROUTE.
- 7.1.1.3 BEKKERSDAL MAIN TAXI RANK KHOMO-EA-HLABA (Origin), ELISBURG MINE TAXI RANK (Destination) -GPWRDMGWTS0518(1000141001GW00050379)FROM BEKKERSDAL MAIN RANK INTO KHOMO-EA-HLABA STREET, LOAD; PROCEED TO R28 ROAD, TURN LEFT INTO R28, THEN PROCEED STRAIGHT AND CROSS THE FOUR WAY STOP, DROP OFF AND PICK UP, THEN TURN RIGHT INTO A ROAD WHICH PASSES HILLSHAVEN, THEN TURN LEFT INTO A ROAD LEADING TOWARD THE MINE AND TURN LEFT INTO A PRIVATE MINE ROAD LEADING TO ELISBURG MINE RANK AND RETURN THE SAME ROUTE

1) AOGPGP0110211 2) J DHLAMINI 6512025478080 7	3) 3541 MOLAPO STREET, BEEKERSDAL, WESTONARIA, 1779 GREATER WESTONARIA TRANSPORT SERVICES
4) not available New OL	5) 1 x 13 (Seating)
6)	Gazette Number: WR30 (18 Apr 2012)

- 7.1.) Proposed List of Routes
- 7.1.1.) Minibus taxi-type service
- 7.1.1.1. BEKKERSDAL MAIN TAXI RANK KHOMO-EA-HLABA (Origin), POORTJIE MAIN TAXI RANK (Destination) -GWRDMGWTS0539(1001H51001H000050377)FROM BEKKERSDAL KHOMO-EA-HLABA TAXI RANK, LOAD, TURN LEFT INTO KHOMO-EA-HLABA STREET, PROCEED AND TURN LEFT INTO R28, PROCEED PASS FOURWAY STOP (JHB-POTCH). PROCEED ON R28 AND ENTER POORTJIE MAIN TAXI RANK, DROP OFF AND LOAD AND BACK USING SAME ROUTE TO BEKKERSDAL VIA WESTONARIA
- 7.1.1.2. BEKKERSDAL MAIN TAXI RANK KHOMO-EA-HLABA (Origin), KLOOF MINE TAXI RANK (Destination) -GPWRDMGWTS0519(1001H51001GX00050378)FROM BEKKERSDAL MAIN RANK INTO KHOMO-EA-HLABA STREET, LOAD, TURN LEFT INTO R28, PROCEED PAST SIMUNYE SETTLEMENT INTO FOURWAY STOP, THEN TURN RIGHT INTO N12, PROCEED TILL PROTEA, DROP OFF AND LOAD ALONG THE ROAD, PROCEED TILL LIBANON PRIVATE ROAD, DROP OFF AND PICK UP ALONG THE ROAD, PROCEED AND TURN LEFT INTO

GLENHARVIE PRIVATE ROAD, PROCEED AND TURN LEFT INTO BARNSKLOOF DRIVE, DROP OFF AND PICK UP NEXT TO TOTAL GARAGE, PROCEED AND DROP OFF ALONG THE ROAD TILL STOP SIGN, THEN TURN LEFT INTO WATERSKLOOF STREET, PROCEED PASSING FOUR-WAY STOP, TURN RIGHT INTO BLOMSKLOOF STREET, DROP OFF AND PICK UP AT SPAR, PROCEED AND TURN RIGHT INTO DEVILLIERS KLOOF STREET, DROP OFF AND PICK UP TILL T-JUNCTION, TURN LEFT INTO PROTEA STREET, PROCEED AND DROP OFF/PICK UP TILL PINE STREET AND RETURN THE SAME ROUTE, TURN LEFT INTO GLENHARVIE/KLOOF PRIVATE ROAD, PROCEED PASS KLOOF MINE OFFICES, DROP OFF AND PICK UP ALONG THE ROAD, PROCEED TO THREE WAY STOP AND TURN LEFT INTO KLOOF MINE TAXI RANK, DROP OFF AND LOAD AND BACK THE SAME ROUTE.

- 7.1.1.3. WESTONARIA MAIN TAXI RANK (DAVIES STREET) (Origin), CARLETONVILLE MAIN TAXI RANK (Destination) -GPWRDMGWTS0528(1000VO10000M10051617)FROM DAVIES STREET TAXI RANK, LOAD, PROCEED INTO ALLEN STREET, TURN RIGHT INTO BOTHA STREET, TURN LEFT INTO LIBANON GOLD MINE PRIVATE ROAD, THEN TURN RIGHT INTO N12 (JOHANNESBURG-POTCHEFSTROOM ROAD), THEN TURN RIGHT INTO R501, PROCEED PASS COROBRICK, DROP OFF, PROCEED TO EAST-DRIEFONTEIN ROAD, DROP OFF, PROCEED TO WEST-DRIEFONTEIN ROAD, DROP OFF, PROCEED TO FOUR WAY STOP, TURN INTO AGNEW STREET, PROCEED OVER RAILWAY LINE INTO AGATE STREET,PROCEED PASS ANNAN ROAD, THEN TURN INTO ONYX AVENUE, THEN TURN LEFT INTO CARLETONVILLE TAXI RANK, DROP OFF AND LOAD. AND BACK SAME ROUTE.
- 7.1.1.4. BEKKERSDAL MAIN TAXI RANK KHOMO-EA-HLABA (Origin), LEEUDOORN MINE TAXI RANK (Destination) -GPWRDMGWTS0511(1001H51001GY00051613)FROM BEKKERSDAL MAIN TAXI RANK, LOAD, TURN RIGHT INTO KHOMO-EA-HLABA STREET, PROCEED TO R28 ROAD, TURN LEFT INTO R28, THEN TURN RIGHT INTO N12, LEADING TO POTCHEFSTROOM, THEN TURN LEFT INTO A PRIVATE ROAD, DROP OFF AND LOAD, PROCEED PASS GLENHARVIE, THEN TURN RIGHT INTO A PRIVATE ROAD LEADING TO LEEUDORN MINE TAXI RANK DROP OFF AND LOAD AND RETURN THE SAME ROUTE.
- 7.1.1.5. WESTONARIA MAIN TAXI RANK (DAVIES STREET) (Origin), LIBANON MINE TAXI RANK (Destination) -GPWRDMGWTS0514(1000VO1001GZ00051614)FROM WESTONARIA DAVIES STREET TAXI RANK, LOAD, TURN LEFT INTO PRESIDENT STYN STREET, TURN RIGHT INTO BOTHA STREET WHICH JOINS BRIDGES STREET, THEN PROCEED STRAIGHT TO LIBANON MINE TAXI RANK. DROP OFF AND LOAD. AND RETURN THE SAME ROUTE
- 7.1.1.6. WESTONARIA MAIN TAXI RANK (DAVIES STREET) (Origin), VENTERSPOST AND TOWNSHIP PICK UP POINT NEXT TO POST OFFICE (Destination) - GPWRDMGWTS0520(1001GU1001H100050406)FROM WESTONARIA FORBES RANK, LOAD, TURN LEFT INTO FORBES STREET, THEN LEFT INTO CONDRINGTON STREET, THEN RIGHT OVER THE RAILWAY CROSSING, PROCEED AND TURN LEFT INTO VANDERBIJL STREET, PROCEED STRAIGHT TO VENTERPOST MINE, DROP OFF AND LOAD, THEN PROCEED TO VENTERPOST TOWNSHIP, DROP OFF AND LOAD. AND RETURN THE SAME ROUTE.
- 7.1.1.7. WESTONARIA MAIN TAXI RANK (DAVIES STREET) (Origin), RANDFONTEIN STATION MAIN TAXI RANK (Destination) - GPWRDMGWTS0526(1001GT1001G110050407)FROM FORBES STREET TAXI RANK, LOAD, PROCEED INTO FORBES STREET, PROCEED INTO BOTHA STREET, PROCEED UP TO EDWARDS STREET, TURN RIGHT INTO R28, PROCEED TO PEZVALLEY ROAD, DROP OFF, PROCEED TO SEGAETSHO ROAD DROP OFF, PROCEED TO NGQONYELA STREET, DROP OFF, PROCEED TO FOUR-WAY STOP, DROP OFF, PROCEED TO MAIN REEF ROAD IN RANDFONTEIN, TURN LEFT INTO TWEEDE STREET, TURN RIGHT INTO VILLAGE STREET, DROP OFF, PROCEED TO SUTHERLAND STREET, TURN LEFT INTO RANDFONTEIN STATION TAXI RANK, DROP OFF AND LOAD AND RETURN THE SAME ROUTE.
- 7.1.1.8. WESTONARIA MAIN TAXI RANK (DAVIES STREET) (Origin), KLOOF MINE TAXI RANK (Destination) -GPWRDMGWTS0510(1000VO1001GX00050404)FROM WESTONARIA DAVIES STREET TAXI RANK, LOAD, TURN LEFT INTO PRESIDENT STYN STREET, TURN RIGHT INTO VAN RIEBEECK STREET, TURN RIGHT INTO JAN BLIGNAUT STREET, THEN TURN RIGHT INTO N12 LEADING TO POTCHEFSTROOM, THEN TURN LEFT INTO A PRIVATE ROAD, DROP OFF AND PICK UP, TURN LEFT INTO BURNSKLOOF DRIVE, DROP OFF NEXT TO TOTAL GARAGE, PROCEED AND TURN LEFT INTO WATERKLOOF STREET, PROCEED PASS FOURWAY STOP, TURN RIGHT INTO BLOMSKLOOF DRIVE, PROCEED AND DROP OFF AND PICK UP AT SPAR, PROCEED AND TURN RIGHT INTO BULIERSKLOOF STREET, DROP OFF, PROCEED AND TURN LEFT INTO PROTEA AVENUE, DROP OFF, TURN BACK AT PINE STREET AND RETURN ALONG PROTEA AVENUE, TURN LEFT INTO GLENHARVIE ROAD, PROCEED PASS KLOOF MINE MAIN OFFICES, PROCEED AND TURN LEFT INTO THE KLOOF OLD POST OFFICES, PROCEED AND TURN RIGHT INTO THE MINE MAIN GATE, PROCEED INTO THE MINE TAXI RANK, DROP OFF AND LOAD.RETURN THE SAME ROUTE
- 7.1.1.9. WESTONARIA MAIN TAXI RANK (EDWARD STREET) (Origin), COOKE 3 MINE TAXI RANK (Destination) -GPWRDMGWTS0527(1001GU1001HB10050405)FROM WESTONARIA EDWARD STREET MAIN TAXI RANK, LOAD, TURN RIGHT FORBES STREET, PROCEED AND TURN LEFT INTO VAN REEBIEK STREET, TURN LEFT INTO

NEPTUNUS STREET, TURN RIGHT INTO R28, TURN LEFT INTO N12, PROCEED PASS SIMUNYE EXT 4, TURN LEFT INTO COOK SECTION PRIVATE RD, PROCEED ACROSS RAILWAY LINE, PROCEED AND ENTER COOK 3 MINE TAXI RANK, DROP OFF AND LOAD. RETURN THE SAME ROUTE

- 7.1.1.1 WESTONARIA MAIN TAXI RANK (DAVIES STREET) (Origin), ELISBURG MINE TAXI RANK (Destination) -GPWRDMGWTS0509(1000VO1001GW00050402)FROM WESTONARIA DAVIES STREET RANK, LOAD, PROCEED INTO PRESIDENT STREET, PROCEED INTO VAN RIEBEECK STREET, PROCEED INTO NEPTUNUS STREET, THEN TURN RIGHT INTO R28, PROCEED PASS FOUR WAY STOP, DROP OFF AND PICK UP ALONG R28, PROCEED INTO R28 ROAD LEADING TO VEREENIGING, THEN TURN RIGHT INTO A PRIVATE ROAD PASSING HILLSHAVEN, DROP OFF AND PICK UP, THEN PROCEED INTO D1520 ROAD, TURN LEFT INTO A PRIVATE ROAD LEADING TO ELISBURG MINE TAXI RANK. DROP OFF AND LOAD AND RETURN THE SAME ROUTE.
- 7.1.1.1 WESTONARIA MAIN TAXI RANK (DAVIES STREET) (Origin), LENASIA & BARA STATION MAIN TAXI RANK (TRADE ROUTE MALL) (Destination) - GPWRDMGWTS0522(1000VO1001H300050403)FROM WESTONARIA DAVIES STREET RANK, LOAD, PROCEED INTO PRESIDENT STREET, PROCEED INTO VAN RIEBEECK STREET, PROCEED INTO NEPUTUNUS STREET, TURN RIGHT INTO R28, THEN LEFT INTO N12, PROCEED TO ZUURBEKOM GARAGE, DROP OFF AND LOAD, PROCEED INTO R558, LEADING TO LENASIA, PROCEED OVER THE RAILWAY CROSSING, PROCEED TO TRADE ROUTE MALL MAIN RANK, DROP OFF BACK, RETURN BACK TO N12 LEADING TO JOHANNESBURG, THEN TURN LEFT INTO OLD POTCHEFSTROOM ROAD, PROCEED TO PROTEA GARDEN MALL, DROP OFF, PROCEED TO MOROKA POLICE STATION, DROP OFF ALONG THE ROAD, PROCEED TO PIMVILLE, DROP OFF ALONG THE ROAD, PROCEED TO BARAGWANATH TAXI RANK, DROP OFF AND LOAD.

AND RETURN THE SAME ROUTE

- 7.1.1.1 WESTONARIA MAIN TAXI RANK (DAVIES STREET) (Origin), POORTJIE MAIN TAXI RANK (Destination) -GPWRDMGWTS0515(1000VO1001H000050400)FROM WESTONARIA DAVIES STREET RANK, LOAD, PROCEED INTO PRESIDENT STREET, PROCEED INTO NEPTUNUS STREET, THEN TURN RIGHT INTO R28, PROCEED PASS FOUR WAY STOP, ALONG R28 DROP OFF, PROCEED TO ENGEN GARAGE DROP OFF AND PICK UP, PROCEED TO JACHFONTEIN, DROP OFF AND PICK UP, PROCEED AND TURN LEFT INTO A ROAD LEADING TO POORTJIE MAIN RANK, DROP OFF AND LOAD AND RETURN THE SAME ROUTE
- 7.1.1.1 BEKKERSDAL MAIN TAXI RANK KHOMO-EA-HLABA (Origin), WESTERN AREAS MINE MAIN TAXI RANK (Destination) - GPWRDMGWTS0538(1000VO1001GV00050401)FROM BEKKERSDAL MAIN TAXI RANK, LOAD, TURN LEFT INTO KHOMO-EA-HLABA STREET, TURN LEFT INTO R28, PROCEED PAST SIMUNYE SETTLEMENT, TURN LEFT INTO N12, THEN TURN RIGHT INTO PRIVATE ROAD LEADING TO WESTERN AREAS MINE TAXI RANK, DROP OFF AND LOAD. AND RETURN THE SAME ROUTE
- 7.1.1.1 BEKKERSDAL MAIN TAXI RANK KHOMO-EA-HLABA (Origin), RANDFONTEIN STATION MAIN TAXI RANK (Destination) - GPWRDMGWTS0525(1000141001G110050398)FROM KHOMO-EA-HLABA STREET, LOAD, TURN RIGHT INTO R28 TO RANDFONTEIN, PROCEED TO PELZVALLEY ROAD, DROP OFF AND PICK UP ALONG THE ROAD, PROCEED TO SEGAETSHO ROAD, DROP OFF AND PICK UP, PROCEED TO NGQONYELA STREET, DROP OFF AND PICK UP, PROCEED TO FOUR WAY STOP, DROP OFF, PROCEED TO RANDFONTEIN MAIN REEF ROAD, TURN LEFT INTO TWEEDE STREET, AND TURN RIGHT INTO VILLAGE STREET, DROP OFF, PROCEED TO SUTHERLAND STREET, TURN LEFT AND ENTER RANDFONTEIN STATION MAIN TAXI RANK, DROP OFF AND LOAD AND RETURN SAME ROUTE.
- 7.1.1.1 WESTONARIA MAIN TAXI RANK (DAVIES STREET) (Origin), LEEUDOORN MINE TAXI RANK (Destination) -GPWRDMGWTS0512(1000VO1001GY00050399)FROM WESTONARIA DAVIES STREET MAIN RANK, LOAD, TURN LEFT INTO PRESIDENT STEIN STREET, PROCEED AND TURN RIGHT INTO VAN BIEBEEK STREET, TURN RIGHT INTO JAN BLIGNAUT ROAD, PROCEED AND JOIN N12 LEADING TO POTCEFSTROOM, THEN TURN LEFT INTO A PRIVATE ROAD, DROP OFF AND LOAD, PROCEED PASS GLENHARVIE, THEN TURN RIGHT INTO A PRIVATE ROAD LEADING TO LEEUDORN MINE TAXI RANK, DROP OFF AND LOAD AND RETURN THE SAME ROUTE
- 7.1.1.1 BEKKERSDAL MAIN TAXI RANK KHOMO-EA-HLABA (Origin), MACHAENENG TAXI RANK (Destination) -GPWRDMGWTS0547(1000141001H800050395)FROM BEKKERSDAL TAXI RANK, LOAD, TURN LEFT INTO KHOMO-EA-HLABA STREET, PROCEED AND TURN LEFT INTO R28 TO VEREENIGING, PROCEED AND PASS THE JHB-POTCH FOUR-WAY STOP. PROCEED ON R28 AND TURN LEFT INTO GOLDEN HIGHWAY, AND TURN RIGHT INTO EVATON. COLLECT HAWKERS FROM THE FOLLOWING ADDRESS – 293 AVENDAL RD, 276 BATES ROAD, 293 WEST ROAD, 380 AVONDAL ROAD, 277 AVONDAL RD BACK THE SAME ROUTE

- 7.1.1.1 WESTONARIA MAIN TAXI RANK (FORGES STREET) (Origin), RANDFONTEIN STATION MAIN TAXI RANK (Destination) - GPWRDMGWTS0501(1001GT1001G110050397)FROM WESTONARIA FORBES STREET MAIN TAXI RANK, LOAD, PROCEED INTO FORBES STREET, PROCEED INTO BOTHA STREET, PROCEED TO EDWARD STREET, PROCEED INTO R28, DROP-OFF AND LOAD NEXT TO SEGAETSHO ROAD, PROCEED TO NGQONYELA STREET, DROP -OFF AND PICK UP, PROCEED TO FOUR WAYS STOP, DROP OFF, PROCEED TO RANDFONTEIN MAIN REEF ROAD AND THEN TURN LEFT INTO TWEEDE STREET, TURN RIGHT INTO VILLAGE STREET, DROP OFF, PROCEED TO SUTHERLAND STREET, TURN RIGHT INTO RANDFONTEIN STATION MAIN TAXI RANK, DROP OFF AND LOAD. RETURN THE SAME ROUTE
- 7.1.1.1 BEKKERSDAL MAIN TAXI RANK KHOMO-EA-HLABA (Origin), CARLETONVILLE MAIN TAXI RANK (Destination) -GPWRDMGWTS0529(10001410000M10050393)FROM BEKKERSDAL TAXI RANK ON KHOMO-EA-HLABA STREET, LOAD, TURN LEFT INTO R28, PROCEED PAST SIMUNYE SETTLEMENT UNTIL FOURWAY STOP (JOHANNESBURG-POTCHEFSTROOM). TURN RIGHT INTO N12 WEST, PROCEED AND TURN RIGHT INTO R501, PROCEED TO COROBRICK, DROP OFF, PROCEED TO EAST-DRIEFONTEIN ROAD, DROP OFF, PROCEED TO WEST-DRIEFONTEIN ROAD, DROP OFF, PROCEED TO FOURWAY STOP, TURN RIGHT INTO AGNEW ROAD, PROCEED OVER RAILWAY LINE INTO AGATE STREET, PROCEED PASS ANNAN ROAD, THEN TURN INTO ONXY AVENUE, AND THEN TURN LEFT INTO CARLETONVILLE TAXI RANK, DROP OFF AND LOAD AND BACK THE SAME ROUTE
- 7.1.1.1 BEKKERSDAL MAIN TAXI RANK KHOMO-EA-HLABA (Origin), JOHANNESBURG WANDERES MAIN RANK (Destination) - GPWRDMGWTS0524(1000141001H600050394)FROM BEKKERSDAL TAXI RANK, LOAD, PROCEED INTO KHOMO-EA-HLABA STREET, PROCEED PASS BEKKERSDAL WEST CLINIC UNTIL STOP SIGN, TURN RIGHT INTO R28. AT THE FOUR-WAY STOP, TURN LEFT INTO N12, PROCEED PASS ZUURBEKOM GARAGE, DROP OFF AND PICK UP, PROCEED TO LENZ N12 ROBOT, DROP OFF ALONG THE ROAD, PROCEED PASS THE SOWETO TURN-OFF, PROCEED ON N12, TURN LEFT INTO M2 EAST AND THEN TURN INTO RISSIK STREET. TURN RIGHT INTO BREE STREET AND THEN TURN LEFT INTO WANDERERS STREET, PROCEED AND ENTER WANDERES TAXI RANK. DROP OFF AND LOAD AND BACK THE SAME ROUTE.
- 7.1.1.2 BEKKERSDAL MAIN TAXI RANK KHOMO-EA-HLABA (Origin), WESTERN AREAS MINE MAIN TAXI RANK (Destination) - GPWRDMGWTS0517(1000141001GV00050391)FROM BEKKERSDAL MAIN RANK KHOMO-EA-HLABA STREET, LOAD, TURN LEFT INTO R28 PROCEED, PROCEED PAST SIMUNYE SETTLEMENT, PROCEED TO FOUR WAY STOP, DROP OFF AND LOAD THEN TURN LEFT INTO N12, THEN TURN RIGHT INTO A PRIVATE ROAD LEADING STRAIGHT TO WESTERN AREAS MINE TAXI RANK, DROP OFF AND LOAD AND RETURN THE SAME ROUTE
- 7.1.1.2 BEKKERSDAL MAIN TAXI RANK KHOMO-EA-HLABA (Origin), WESTONARIA MAIN TAXI RANK (EDWARD STREET) (Destination) - GPWRDMGWTS0505(1000141001GU00050392)FROM BEKKERSDAL MAIN TAXI RANK, LOAD, TURN RIGHT INTO KHOMO-EA-HLABA STREET, PROCEED AND TURN LEFT INTO R28, PROCEED AND TURN RIGHT INTO VAN DER BEIJL STREET. DROP OFF AND PICK UP, PROCEED TO GRINAKER, DROP OFF AND PICK UP, THEN TURN LEFT TO RAILWAY CROSSING, THEN TURN RIGHT INTO INDUSTRIAL AREA INTO DARFCALL STREET, PROCEED AND TURN LEFT INTO EDWARD AVENUE, PROCEED AND TURN RIGHT INTO THE WESTONARIA EDWARD STREET TAXI RANK. DROP OFF AND LOAD.

RETURN THE SAM EROUTE

ALTERNATIVELY: FROM R28, DROP OFF AT REAKAGA ROAD, PROCEED AND TURN BACK INTO EDWARD STREET, PROCEED ON EDWARD AND DROP OFF ALONG THE ROAD, PROCEED UNTIL YOU EBTER THE WESTONARION EDWARD STREET TAXI RANK

- 7.1.1.2 BEKKERSDAL MAIN TAXI RANK KHOMO-EA-HLABA (Origin), COOKE 1, 2,3 & DOORNKOP MINE TAXI RANK (Destination) - GPWRDMGWTS0530(1000141001HA10050389)FROM BEKKERSDAL MAIN RANK, LOAD, TURN LEFT INTO KHOMO-EA-HLABA STREET, TURN LEFT INTO PANYA-PANYA STREET, THEN PROCEED TOWARDS THE NORTH-WEST, EXIT INTO THE ROAD BETWEEN R28 & R559, THEN TURN RIGHT INTO COOKE 2 MINE RANK, DROP OFF AND LOAD, PROCEED TO COOKE 3 MINE RANK, DROP OFF AND LOAD, PROCEED TO COOKE 1 MINE RANK, DROP OFF AND LOAD, RETURN BACK TO R559, PROCEED AND TURN LEFT INTO R558, PROCEED AND RETURN THE SAME ROUTE TO BEKKERSDAL
- 7.1.1.2 BEKKERSDAL MAIN TAXI RANK KHOMO-EA-HLABA (Origin), LENASIA & BARA MAIN TAXI RANK (STATRADE ROUTE MALL) (Destination) - GPWRDMGWTS0521(1000141001H200050390)FROM BEKKERSDAL MAIN RANK, RIGHT INTO KHOMO-EA-HLABA STREET, LOAD, THEN TURN LEFT INTO R28, THEN TURN LEFT INTO N12 LEADING TO JOHANNESBURG, THEN TURN RIGHT INTO R558 LEADING TO LENASIA, THEN TURN LEFT AND PROCEED OVER THE RAILWAY CROSSING, PROCEED TO MAIN RANK TRADE ROUTE MALL, DROP OFF, THEN

BACK TO N12 LEADING TO JOHANNESBURG, THEN TURN LEFT INTO OLD POTCHEFSTROOM ROAD, STRAIGHT, PASS PROTEA GARDENS MALL, DROP OFF, PROCEED TO MOROKA POLICE STATION, DROP OFF ALONG THE ROAD, PROCEED TO PIMVILLE, DROP OFF, PROCEED TO BARAGWANATH TAXI RANK, DROP OFF AND LOAD AND RETURN THE SAME ROUTE.

- 7.1.1.2 BEKKERSDAL MAIN TAXI RANK KHOMO-EA-HLABA (Origin), VENTERSPOST AND TOWNSHIP PICK UP POINT NEXT TO POST OFFICE (Destination) - GPWRDMGWTS0532(1000141001H100050387)FROM BEKKERSDAL MAIN RANK, LOAD, TURN LEFT INTO KHOMO-EA-HLABA STREET, PROCEED STRAIGHT AND PASS THE R28, TURN RIGHT INTO A ROAD LEADING TO VENTERSPOST, PROCEED AND DROP OFF AT STOP SIGN, TURN RIGHT INTO VENTERSPOST PRIVATE ROAD PROCEED AND ENTER VENTERSPOST TOWNSHIP TEMPORARY TAXI RANK NEXT TO POST OFFICE, DROP OFF AND LOAD, RETURN BACK THE SAME ROUTE
- 7.1.1.2 BEKKERSDAL MAIN TAXI RANK KHOMO-EA-HLABA (Origin), LERATON HOSPITAL TAXI RANK (Destination) -GPWRDMGWTS0531(1000141001H910050388)FROM BEKKERSDAL MAIN RANK, LOAD, TURN LEFT INTO KHOMO-EA-HLABA STREET, TURN LEFT INTO PANYA-PANYA STREET, PROCEED TO THE NORTH WEST EXIT, TURN RIGHT INTO THE ROAD BETWEEN R28 & R558, THEN STRAIGHT AND TURN LEFT INTO R559. THEN STRAIGHT AND PASS A FOURWAY STOP, AND LEFT INTO LERATONG HOSPITAL MAIN TAXI RANK, DROP OFF ANDLOAD AND RETURN SAME ROUTE
- 7.1.1.2 BEKKERSDAL MAIN TAXI RANK KHOMO-EA-HLABA (Origin), CARLETONVILLE MAIN TAXI RANK (Destination) -GPWRDMGWTS0535(10001410000M10050385)FROM BEKKERSDAL MAIN RANK, LOAD, TURN LEFT INTO KHOMO-EA-HLABA STREET, PROCEED AND TURN LEFT INTO R28, PROCEED TILL FOUR-WAY STOP (JHB-POTCH), TURN RIGHT INTO N12 WEST, PROCEED AND TURN RIGHT INTO R501, PROCEED UNTIL FOUR-WAY STOP, TURN RIGHT INTO ADNEW STREET, PROCEED OVER RAILWAY LINE INTO AGATE STREET. PROCEED ACROSS ANNAN ROAD, PROCEED INTO ONXY AVENUE, THEN TURN LEFT INTO CARLETONVILLE TAXI RANK, DROP OFF AND LOAD AND BACK THE SAME ROUTE
- 7.1.1.2 BEKKERSDAL MAIN TAXI RANK KHOMO-EA-HLABA (Origin), ELISBURG MINE TAXI RANK (Destination) -GPWRDMGWTS0537(1000141001GW00050386)FROM BEKKERSDAL MAIN RANK, LOAD, TURN LEFT INTO KHOMO-EA-HLABA STREET, PROCEED AND TURN LEFT INTO R28 TURN RIGHT INTO N12, PROCEED STRAIGHT UNTIL TURNING RIGHT INTO ROAD PASSING HILLSHAVEN, TURN LEFT INTO ROAD LEADING TO ELISBURG MINE TAXI RANK, DROP OFF AND LOAD AND RETURN BACK TO BEKKERSDAL PASS WESTONARIA
- 7.1.1.2 BEKKERSDAL MAIN TAXI RANK KHOMO-EA-HLABA (Origin), LIBANON MINE TAXI RANK (Destination) -GPWRDMGWTS0534(1000141001GZ00050383)FROM BEKEKRSDAL MAIN RANK, LOAD, TURN LEFT INTO KHOMO-EA-HLABA STREET, PROCEED AND TURN LEFT INTO R28, TURN RIGHT INTO VANDERBIJL STREET. TURN LEFT AND PROCEED OVER RAILWAY LINE, TURN RIGHT INTO BRIDGES STREET, THEN PROCEED STRAIGHT TO LIBANON MINE TAXI RANK, DROP OFF AND LOAD RETURN USING SAME ROUTE BACK TO BEKKERSDAL
- 7.1.1.2 BEKKERSDAL MAIN TAXI RANK KHOMO-EA-HLABA (Origin), KLOOF MINE TAXI RANK (Destination) -GWRDMGWTS0536(1000141001GX00050384)FROM BEKKERSDAL MAIN RANK, LOAD, TURN LEFT INTO KHOMO-EA-HLABA STREET, PROCEED AND TURN LEFT INTO R28, TURN RIGHT INTO N12, THEN TURN LEFT INTO ROAD PASSING GLENHARVIE. THEN TURN LEFT INTO PRIVATE ROAD LEADING STRAIGHT TO KLOOF MINE TAXI RANK, DROP OFF AND LOAD AND RETURN BACK SAME ROUTE
- 7.1.1.3 WESTONARIA MAIN TAXI RANK (DAVIES STREET) (Origin), WESTERN AREAS MINE MAIN TAXI RANK (Destination) - GPWRDMGWTS0508(1000141001GV00050381)FROM WESTONARIA DAVIES STREET RANK, LOAD, PROCEED INTO PRESIDENT STREET, PROCEED INTO VAN RIEBECK STREET, PROCEED INTO NEPTUNUS STREET, THEN TURN RIGHT INTO R28, PROCEED AND TURN LEFT INTO N12, THEN TURN RIGHT INTO A PRIVATE ROAD LEADING STRAIGHT TO WESTERN AREAS MINE TAXI RANK, DROP OFF AND LOAD AND RETURN THE SAME ROUTE.
- BEKKERSDAL MAIN TAXI RANK KHOMO-EA-HLABA (Origin), LEEUDOORN MINE TAXI RANK (Destination) -7.1.1.3 GPWRDMGWTS0533(1000141001GY00050382)FROM BEKKERSDAL MAIN RANK, LOAD, TURN LEFT INTO KHOMO-EA-HLABA STREET, PROCEED AND TURN LEFT INTO R28, THEN TURN RIGHT INTO N12, TURN LEFT INTO PRIVATE ROAD PASSING GLENHARVIE, THEN TURN RIGHT INTO LEEUDORN MINE TAXI RANK, DROP OFF AND LOAD.

- 7.1.1.3 BEKKERSDAL MAIN TAXI RANK KHOMO-EA-HLABA (Origin), ELISBURG MINE TAXI RANK (Destination) -GPWRDMGWTS0518(1000141001GW00050379)FROM BEKKERSDAL MAIN RANK INTO KHOMO-EA-HLABA STREET, LOAD; PROCEED TO R28 ROAD, TURN LEFT INTO R28, THEN PROCEED STRAIGHT AND CROSS THE FOUR WAY STOP, DROP OFF AND PICK UP, THEN TURN RIGHT INTO A ROAD WHICH PASSES HILLSHAVEN, THEN TURN LEFT INTO A ROAD LEADING TOWARD THE MINE AND TURN LEFT INTO A PRIVATE MINE ROAD LEADING TO ELISBURG MINE RANK AND RETURN THE SAME ROUTE
- 7.1.1.3 BEKKERSDAL MAIN TAXI RANK KHOMO-EA-HLABA (Origin), POORTJIE MAIN TAXI RANK (Destination) -GPWRDMGWTS0516(1000141001H000050380)FROM BEKKERSDAL MAIN RANK KHOMO-EA-HLABA STREET, LOAD, TURN LEFT INTO R28, PROCEED PAST SIMUNYE SETTLEMENT, PROCEED PASS FOUR WAY STOP, PROCEED ALONG R28 TO ENGEN GARAGE, DROP OFF AND PICK UP, THEN PROCEED STRAIGHT ALONG A ROAD LEADING TO VEREENIGING THEN TURN LEFT INTO A ROAD LEADING TO POORTJIE TAXI RANK, DROP OFF AND LOAD AND RETURN THE SAME ROUTE.
- 7.1.1.3 BEKKERSDAL MAIN TAXI RANK KHOMO-EA-HLABA (Origin), LIBANON MINE TAXI RANK (Destination) -GPWRDMGWTS0513(1001H51001GZ00050376)FROM BEKEKRSDAL MAIN RANK, LOAD, TURN LEFT INTO KHOMO-EA-HLABA STREET, PROCEED TO R28 ROAD,TURN LEFT INTO R28, TURN RIGHT INTO VANDERBIJL STREET, TURN LEFT AND PROCEED OVER THE RAIL-WAY CROSSING,THEN TURN RIGHT AND LEFT THEN PROCEED STRAIGHT AND TURN RIGHT INTO BRIDGES STREET, PROCEED STRAIGHT TO LIBANON MINE TAXI RANK, DROP OFF AND LOAD RETURN USING SAME ROUTE BACK TO BEKKERSDAL

1) AOGPGP0110235 2) N GCALANGOBUTHI 6706105979088	3) 3 BEGONIA STREET, WESTONARIA, WESTONARIA,
6	1780 GREATER WESTONARIA TRANSPORT
	SERVICES
4) not available New OL	5) 1 x 14 (Seating)
6)	Gazette Number: WR30 (18 Apr 2012)
•	

7.1.) Proposed List of Routes

- 7.1.1.) Minibus taxi-type service
- 7.1.1.1. BEKKERSDAL MAIN TAXI RANK KHOMO-EA-HLABA (Origin), POORTJIE MAIN TAXI RANK (Destination) -GPWRDMGWTS0516(1000141001H000050380)FROM BEKKERSDAL MAIN RANK KHOMO-EA-HLABA STREET, LOAD, TURN LEFT INTO R28, PROCEED PAST SIMUNYE SETTLEMENT, PROCEED PASS FOUR WAY STOP, PROCEED ALONG R28 TO ENGEN GARAGE, DROP OFF AND PICK UP, THEN PROCEED STRAIGHT ALONG A ROAD LEADING TO VEREENIGING THEN TURN LEFT INTO A ROAD LEADING TO POORTJIE TAXI RANK, DROP OFF AND LOAD AND RETURN THE SAME ROUTE.
- 7.1.1.2. WESTONARIA MAIN TAXI RANK (DAVIES STREET) (Origin), WESTERN AREAS MINE MAIN TAXI RANK (Destination) - GPWRDMGWTS0508(1000141001GV00050381)FROM WESTONARIA DAVIES STREET RANK, LOAD, PROCEED INTO PRESIDENT STREET, PROCEED INTO VAN RIEBECK STREET, PROCEED INTO NEPTUNUS STREET, THEN TURN RIGHT INTO R28, PROCEED AND TURN LEFT INTO N12, THEN TURN RIGHT INTO A PRIVATE ROAD LEADING STRAIGHT TO WESTERN AREAS MINE TAXI RANK, DROP OFF AND LOAD AND RETURN THE SAME ROUTE.
- 7.1.1.3. BEKKERSDAL MAIN TAXI RANK KHOMO-EA-HLABA (Origin), KLOOF MINE TAXI RANK (Destination) -GWRDMGWTS0536(1000141001GX00050384)FROM BEKKERSDAL MAIN RANK, LOAD, TURN LEFT INTO KHOMO-EA-HLABA STREET, PROCEED AND TURN LEFT INTO R28, TURN RIGHT INTO N12, THEN TURN LEFT INTO ROAD PASSING GLENHARVIE, THEN TURN LEFT INTO PRIVATE ROAD LEADING STRAIGHT TO KLOOF MINE TAXI RANK, DROP OFF AND LOAD AND RETURN BACK SAME ROUTE
- 7.1.1.4. BEKKERSDAL MAIN TAXI RANK KHOMO-EA-HLABA (Origin), CARLETONVILLE MAIN TAXI RANK (Destination) -GPWRDMGWTS0535(10001410000M10050385)FROM BEKKERSDAL MAIN RANK, LOAD, TURN LEFT INTO KHOMO-EA-HLABA STREET, PROCEED AND TURN LEFT INTO R28, PROCEED TILL FOUR-WAY STOP (JHB-POTCH), TURN RIGHT INTO N12 WEST, PROCEED AND TURN RIGHT INTO R501, PROCEED UNTIL FOUR-WAY STOP, TURN RIGHT INTO ADNEW STREET, PROCEED OVER RAILWAY LINE INTO AGATE STREET, PROCEED ACROSS ANNAN ROAD, PROCEED INTO ONXY AVENUE, THEN TURN LEFT INTO CARLETONVILLE TAXI RANK, DROP OFF AND LOAD AND BACK THE SAME ROUTE
- 7.1.1.5. BEKKERSDAL MAIN TAXI RANK KHOMO-EA-HLABA (Origin), LIBANON MINE TAXI RANK (Destination) -

GPWRDMGWTS0534(1000141001GZ00050383)FROM BEKEKRSDAL MAIN RANK, LOAD, TURN LEFT INTO KHOMO-EA-HLABA STREET, PROCEED AND TURN LEFT INTO R28, TURN RIGHT INTO VANDERBIJL STREET, TURN LEFT AND PROCEED OVER RAILWAY LINE, TURN RIGHT INTO BRIDGES STREET, THEN PROCEED STRAIGHT TO LIBANON MINE TAXI RANK, DROP OFF AND LOAD RETURN USING SAME ROUTE BACK TO BEKKERSDAL

- 7.1.1.6. BEKKERSDAL MAIN TAXI RANK KHOMO-EA-HLABA (Origin), LEEUDOORN MINE TAXI RANK (Destination) -GPWRDMGWTS0533(1000141001GY00050382)FROM BEKKERSDAL MAIN RANK, LOAD, TURN LEFT INTO KHOMO-EA-HLABA STREET, PROCEED AND TURN LEFT INTO R28, THEN TURN RIGHT INTO N12, TURN LEFT INTO PRIVATE ROAD PASSING GLENHARVIE, THEN TURN RIGHT INTO LEEUDORN MINE TAXI RANK, DROP OFF AND LOAD. AND RETURN SAME ROUTE
- 7.1.1.7. BEKKERSDAL MAIN TAXI RANK KHOMO-EA-HLABA (Origin), ELISBURG MINE TAXI RANK (Destination) -GPWRDMGWTS0537(1000141001GW00050386)FROM BEKKERSDAL MAIN RANK, LOAD, TURN LEFT INTO KHOMO-EA-HLABA STREET, PROCEED AND TURN LEFT INTO R28,TURN RIGHT INTO N12, PROCEED STRAIGHT UNTIL TURNING RIGHT INTO ROAD PASSING HILLSHAVEN, TURN LEFT INTO ROAD LEADING TO ELISBURG MINE TAXI RANK, DROP OFF AND LOAD AND RETURN BACK TO BEKKERSDAL PASS WESTONARIA
- 7.1.1.8. BEKKERSDAL MAIN TAXI RANK KHOMO-EA-HLABA (Origin), VENTERSPOST AND TOWNSHIP PICK UP POINT NEXT TO POST OFFICE (Destination) - GPWRDMGWTS0532(1000141001H100050387)FROM BEKKERSDAL MAIN RANK, LOAD, TURN LEFT INTO KHOMO-EA-HLABA STREET, PROCEED STRAIGHT AND PASS THE R28, TURN RIGHT INTO A ROAD LEADING TO VENTERSPOST, PROCEED AND DROP OFF AT STOP SIGN, TURN RIGHT INTO VENTERSPOST PRIVATE ROAD, PROCEED AND ENTER VENTERSPOST TOWNSHIP TEMPORARY TAXI RANK NEXT TO POST OFFICE, DROP OFF AND LOAD. RETURN BACK THE SAME ROUTE
- 7.1.1.9. BEKKERSDAL MAIN TAXI RANK KHOMO-EA-HLABA (Origin), LENASIA & BARA MAIN TAXI RANK (STATRADE ROUTE MALL) (Destination) - GPWRDMGWTS0521(1000141001H200050390)FROM BEKKERSDAL MAIN RANK, RIGHT INTO KHOMO-EA-HLABA STREET, LOAD, THEN TURN LEFT INTO R28, THEN TURN LEFT INTO N12 LEADING TO JOHANNESBURG, THEN TURN RIGHT INTO R558 LEADING TO LENASIA, THEN TURN LEFT AND PROCEED OVER THE RAILWAY CROSSING, PROCEED TO MAIN RANK TRADE ROUTE MALL, DROP OFF, THEN BACK TO N12 LEADING TO JOHANNESBURG, THEN TURN LEFT INTO OLD POTCHEFSTROOM ROAD, STRAIGHT, PASS PROTEA GARDENS MALL, DROP OFF, PROCEED TO MOROKA POLICE STATION, DROP OFF ALONG THE ROAD, PROCEED TO PIMVILLE, DROP OFF, PROCEED TO BARAGWANATH TAXI RANK, DROP OFF AND LOAD AND RETURN THE SAME ROUTE.
- 7.1.1.1 BEKKERSDAL MAIN TAXI RANK KHOMO-EA-HLABA (Origin), LERATON HOSPITAL TAXI RANK (Destination) -GPWRDMGWTS0531(1000141001H910050388)FROM BEKKERSDAL MAIN RANK, LOAD, TURN LEFT INTO KHOMO-EA-HLABA STREET, TURN LEFT INTO PANYA-PANYA STREET, PROCEED TO THE NORTH WEST EXIT, TURN RIGHT INTO THE ROAD BETWEEN R28 & R558, THEN STRAIGHT AND TURN LEFT INTO R559. THEN STRAIGHT AND PASS A FOURWAY STOP, AND LEFT INTO LERATONG HOSPITAL MAIN TAXI RANK, DROP OFF AND LOAD. AND RETURN SAME ROUTE
- 7.1.1.1 BEKKERSDAL MAIN TAXI RANK KHOMO-EA-HLABA (Origin), COOKE 1, 2,3 & DOORNKOP MINE TAXI RANK (Destination) - GPWRDMGWTS0530(1000141001HA10050389)FROM BEKKERSDAL MAIN RANK, LOAD, TURN LEFT INTO KHOMO-EA-HLABA STREET, TURN LEFT INTO PANYA-PANYA STREET, THEN PROCEED TOWARDS THE NORTH-WEST, EXIT INTO THE ROAD BETWEEN R28 & R559, THEN TURN RIGHT INTO COOKE 2 MINE RANK, DROP OFF AND LOAD, PROCEED TO COOKE 3 MINE RANK, DROP OFF AND LOAD,PROCEED TO COOKE 1 MINE RANK, DROP OFF AND LOAD, RETURN BACK TO R559, PROCEED AND TURN LEFT INTO R558, PROCEED AND RETURN THE SAME ROUTE TO BEKKERSDAL
- 7.1.1.1 BEKKERSDAL MAIN TAXI RANK KHOMO-EA-HLABA (Origin), WESTERN AREAS MINE MAIN TAXI RANK (Destination) - GPWRDMGWTS0517(1000141001GV00050391)FROM BEKKERSDAL MAIN RANK KHOMO-EA-HLABA STREET, LOAD,TURN LEFT INTO R28 PROCEED, PROCEED PAST SIMUNYE SETTLEMENT, PROCEED TO FOUR WAY STOP, DROP OFF AND LOAD THEN TURN LEFT INTO N12, THEN TURN RIGHT INTO A PRIVATE ROAD LEADING STRAIGHT TO WESTERN AREAS MINE TAXI RANK, DROP OFF AND LOAD AND RETURN THE SAME ROUTE
- 7.1.1.1 BEKKERSDAL MAIN TAXI RANK KHOMO-EA-HLABA (Origin), CARLETONVILLE MAIN TAXI RANK (Destination) -GPWRDMGWTS0529(10001410000M10050393)FROM BEKKERSDAL TAXI RANK ON KHOMO-EA-HLABA STREET, LOAD, TURN LEFT INTO R28, PROCEED PAST SIMUNYE SETTLEMENT UNTIL FOURWAY STOP

(JOHANNESBURG-POTCHEFSTROOM). TURN RIGHT INTO N12 WEST, PROCEED AND TURN RIGHT INTO R501, PROCEED TO COROBRICK, DROP OFF, PROCEED TO EAST-DRIEFONTEIN ROAD, DROP OFF, PROCEED TO WEST-DRIEFONTEIN ROAD, DROP OFF, PROCEED TO FOURWAY STOP, TURN RIGHT INTO AGNEW ROAD, PROCEED OVER RAILWAY LINE INTO AGATE STREET, PROCEED PASS ANNAN ROAD, THEN TURN INTO ONXY AVENUE, AND THEN TURN LEFT INTO CARLETONVILLE TAXI RANK, DROP OFF AND LOAD AND BACK THE SAME ROUTE

- 7.1.1.1 BEKKERSDAL MAIN TAXI RANK KHOMO-EA-HLABA (Origin), RANDFONTEIN STATION MAIN TAXI RANK (Destination) - GPWRDMGWTS0525(1000141001G110050398)FROM KHOMO-EA-HLABA STREET, LOAD, TURN RIGHT INTO R28 TO RANDFONTEIN, PROCEED TO PELZVALLEY ROAD, DROP OFF AND PICK UP ALONG THE ROAD, PROCEED TO SEGAETSHO ROAD, DROP OFF AND PICK UP, PROCEED TO NGQONYELA STREET, DROP OFF AND PICK UP, PROCEED TO FOUR WAY STOP, DROP OFF, PROCEED TO RANDFONTEIN MAIN REEF ROAD, TURN LEFT INTO TWEEDE STREET, AND TURN RIGHT INTO VILLAGE STREET, DROP OFF, PROCEED TO SUTHERLAND STREET, TURN LEFT AND ENTER RANDFONTEIN STATION MAIN TAXI RANK, DROP OFF AND LOAD AND RETURN SAME ROUTE.
- 7.1.1.1 BEKKERSDAL MAIN TAXI RANK KHOMO-EA-HLABA (Origin), MACHAENENG TAXI RANK (Destination) -GPWRDMGWTS0547(1000141001H800050395)FROM BEKKERSDAL TAXI RANK, LOAD, TURN LEFT INTO KHOMO-EA-HLABA STREET, PROCEED AND TURN LEFT INTO R28 TO VEREENIGING, PROCEED AND PASS THE JHB-POTCH FOUR-WAY STOP. PROCEED ON R28 AND TURN LEFT INTO GOLDEN HIGHWAY, AND TURN RIGHT INTO EVATON. COLLECT HAWKERS FROM THE FOLLOWING ADDRESS – 293 AVENDAL RD, 276 BATES ROAD, 293 WEST ROAD, 380 AVONDAL ROAD, 277 AVONDAL RD BACK THE SAME ROUTE
- 7.1.1.1 BEKKERSDAL MAIN TAXI RANK KHOMO-EA-HLABA (Origin), JOHANNESBURG WANDERES MAIN RANK (Destination) - GPWRDMGWTS0524(1000141001H600050394)FROM BEKKERSDAL TAXI RANK, LOAD, PROCEED INTO KHOMO-EA-HLABA STREET, PROCEED PASS BEKKERSDAL WEST CLINIC UNTIL STOP SIGN, TURN RIGHT INTO R28. AT THE FOUR-WAY STOP, TURN LEFT INTO N12, PROCEED PASS ZUURBEKOM GARAGE, DROP OFF AND PICK UP, PROCEED TO LENZ N12 ROBOT, DROP OFF ALONG THE ROAD, PROCEED PASS THE SOWETO TURN-OFF, PROCEED ON N12, TURN LEFT INTO M2 EAST AND THEN TURN INTO RISSIK STREET. TURN RIGHT INTO BREE STREET AND THEN TURN LEFT INTO WANDERERS STREET, PROCEED AND ENTER WANDERES TAXI RANK. DROP OFF AND LOAD AND BACK THE SAME ROUTE.
- 7.1.1.1 BEKKERSDAL MAIN TAXI RANK KHOMO-EA-HLABA (Origin), WESTONARIA MAIN TAXI RANK (EDWARD STREET) (Destination) - GPWRDMGWTS0505(1000141001GU00050392)FROM BEKKERSDAL MAIN TAXI RANK, LOAD, TURN RIGHT INTO KHOMO-EA-HLABA STREET, PROCEED AND TURN LEFT INTO R28, PROCEED AND TURN RIGHT INTO VAN DER BEIJL STREET. DROP OFF AND PICK UP, PROCEED TO GRINAKER, DROP OFF AND PICK UP, THEN TURN LEFT TO RAILWAY CROSSING, THEN TURN RIGHT INTO INDUSTRIAL AREA INTO DARFCALL STREET, PROCEED AND TURN LEFT INTO EDWARD AVENUE, PROCEED AND TURN RIGHT INTO THE WESTONARIA EDWARD STREET TAXI RANK. DROP OFF AND LOAD.

RETURN THE SAM EROUTE

ALTERNATIVELY: FROM R28, DROP OFF AT REAKAGA ROAD, PROCEED AND TURN BACK INTO EDWARD STREET, PROCEED ON EDWARD AND DROP OFF ALONG THE ROAD, PROCEED UNTIL YOU EBTER THE WESTONARION EDWARD STREET TAXI RANK

- 7.1.1.1 WESTONARIA MAIN TAXI RANK (FORGES STREET) (Origin), RANDFONTEIN STATION MAIN TAXI RANK (Destination) - GPWRDMGWTS0501(1001GT1001G110050397)FROM WESTONARIA FORBES STREET MAIN TAXI RANK, LOAD, PROCEED INTO FORBES STREET, PROCEED INTO BOTHA STREET, PROCEED TO EDWARD STREET, PROCEED INTO R28, DROP-OFF AND LOAD NEXT TO SEGAETSHO ROAD, PROCEED TO NGQONYELA STREET, DROP -OFF AND PICK UP, PROCEED TO FOUR WAYS STOP, DROP OFF, PROCEED TO RANDFONTEIN MAIN REEF ROAD AND THEN TURN LEFT INTO TWEEDE STREET, TURN RIGHT INTO VILLAGE STREET, DROP OFF, PROCEED TO SUTHERLAND STREET, TURN RIGHT INTO RANDFONTEIN STATION MAIN TAXI RANK, DROP OFF AND LOAD. RETURN THE SAME ROUTE
- 7.1.1.1 WESTONARIA MAIN TAXI RANK (DAVIES STREET) (Origin), POORTJIE MAIN TAXI RANK (Destination) -GPWRDMGWTS0515(1000VO1001H000050400)FROM WESTONARIA DAVIES STREET RANK, LOAD, PROCEED INTO PRESIDENT STREET, PROCEED INTO NEPTUNUS STREET, THEN TURN RIGHT INTO R28, PROCEED PASS FOUR WAY STOP, ALONG R28 DROP OFF, PROCEED TO ENGEN GARAGE DROP OFF AND PICK UP, PROCEED TO JACHFONTEIN, DROP OFF AND PICK UP, PROCEED AND TURN LEFT INTO A ROAD LEADING TO POORTJIE MAIN RANK, DROP OFF AND LOAD AND RETURN THE SAME ROUTE

- 7.1.1.2 WESTONARIA MAIN TAXI RANK (DAVIES STREET) (Origin), LEEUDOORN MINE TAXI RANK (Destination) -GPWRDMGWTS0512(1000VO1001GY00050399)FROM WESTONARIA DAVIES STREET MAIN RANK, LOAD, TURN LEFT INTO PRESIDENT STEIN STREET, PROCEED AND TURN RIGHT INTO VAN BIEBEEK STREET, TURN RIGHT INTO JAN BLIGNAUT ROAD, PROCEED AND JOIN N12 LEADING TO POTCEFSTROOM, THEN TURN LEFT INTO A PRIVATE ROAD, DROP OFF AND LOAD, PROCEED PASS GLENHARVIE, THEN TURN RIGHT INTO A PRIVATE ROAD LEADING TO LEEUDORN MINE TAXI RANK, DROP OFF AND LOAD AND RETURN THE SAME ROUTE
- 7.1.1.2 WESTONARIA MAIN TAXI RANK (DAVIES STREET) (Origin), ELISBURG MINE TAXI RANK (Destination) -GPWRDMGWTS0509(1000VO1001GW00050402)FROM WESTONARIA DAVIES STREET RANK, LOAD, PROCEED INTO PRESIDENT STREET, PROCEED INTO VAN RIEBEECK STREET, PROCEED INTO NEPTUNUS STREET, THEN TURN RIGHT INTO R28, PROCEED PASS FOUR WAY STOP, DROP OFF AND PICK UP ALONG R28, PROCEED INTO R28 ROAD LEADING TO VEREENIGING, THEN TURN RIGHT INTO A PRIVATE ROAD PASSING HILLSHAVEN, DROP OFF AND PICK UP, THEN PROCEED INTO D1520 ROAD, TURN LEFT INTO A PRIVATE ROAD LEADING TO ELISBURG MINE TAXI RANK. DROP OFF AND LOAD AND RETURN THE SAME ROUTE.
- 7.1.1.2 WESTONARIA MAIN TAXI RANK (DAVIES STREET) (Origin), KLOOF MINE TAXI RANK (Destination) -GPWRDMGWTS0510(1000VO1001GX00050404)FROM WESTONARIA DAVIES STREET TAXI RANK, LOAD, TURN LEFT INTO PRESIDENT STYN STREET, TURN RIGHT INTO VAN RIEBEECK STREET, TURN RIGHT INTO JAN BLIGNAUT STREET, THEN TURN RIGHT INTO N12 LEADING TO POTCHEFSTROOM, THEN TURN LEFT INTO A PRIVATE ROAD, DROP OFF AND PICK UP, TURN LEFT INTO BURNSKLOOF DRIVE, DROP OFF NEXT TO TOTAL GARAGE, PROCEED AND TURN LEFT INTO WATERKLOOF STREET, PROCEED PASS FOURWAY STOP, TURN RIGHT INTO BLOMSKLOOF DRIVE, PROCEED AND DROP OFF AND PICK UP AT SPAR, PROCEED AND TURN RIGHT INTO BLUILIERSKLOOF STREET, DROP OFF, PROCEED AND TURN LEFT INTO PROTEA AVENUE, DROP OFF, TURN BACK AT PINE STREET AND RETURN ALONG PROTEA AVENUE, TURN LEFT INTO GLENHARVIE ROAD, PROCEED PASS KLOOF MINE MAIN OFFICES, PROCEED AND TURN LEFT INTO THE KLOOF OLD POST OFFICES, PROCEED AND TURN RIGHT INTO THE MINE MAIN GATE, PROCEED INTO THE MINE TAXI RANK, DROP OFF AND LOAD.RETURN THE SAME ROUTE
- 7.1.1.2 WESTONARIA MAIN TAXI RANK (DAVIES STREET) (Origin), LENASIA & BARA STATION MAIN TAXI RANK (TRADE ROUTE MALL) (Destination) - GPWRDMGWTS0522(1000VO1001H300050403)FROM WESTONARIA DAVIES STREET RANK, LOAD, PROCEED INTO PRESIDENT STREET, PROCEED INTO VAN RIEBEECK STREET, PROCEED INTO NEPUTUNUS STREET, TURN RIGHT INTO R28, THEN LEFT INTO N12, PROCEED TO ZUURBEKOM GARAGE, DROP OFF AND LOAD, PROCEED INTO R558, LEADING TO LENASIA, PROCEED OVER THE RAILWAY CROSSING, PROCEED TO TRADE ROUTE MALL MAIN RANK, DROP OFF BACK, RETURN BACK TO N12 LEADING TO JOHANNESBURG, THEN TURN LEFT INTO OLD POTCHEFSTROOM ROAD, PROCEED TO PROTEA GARDEN MALL, DROP OFF, PROCEED TO MOROKA POLICE STATION, DROP OFF ALONG THE ROAD, PROCEED TO PIMVILLE, DROP OFF ALONG THE ROAD , PROCEED TO BARAGWANATH TAXI RANK, DROP OFF AND LOAD.


AND RETURN THE SAME ROUTE

- 7.1.1.2 BEKKERSDAL MAIN TAXI RANK KHOMO-EA-HLABA (Origin), WESTERN AREAS MINE MAIN TAXI RANK (Destination) - GPWRDMGWTS0538(1000VO1001GV00050401)FROM BEKKERSDAL MAIN TAXI RANK, LOAD, TURN LEFT INTO KHOMO-EA-HLABA STREET, TURN LEFT INTO R28, PROCEED PAST SIMUNYE SETTLEMENT, TURN LEFT INTO N12, THEN TURN RIGHT INTO PRIVATE ROAD LEADING TO WESTERN AREAS MINE TAXI RANK, DROP OFF AND LOAD. AND RETURN THE SAME ROUTE
- 7.1.1.2 WESTONARIA MAIN TAXI RANK (DAVIES STREET) (Origin), VENTERSPOST AND TOWNSHIP PICK UP POINT NEXT TO POST OFFICE (Destination) - GPWRDMGWTS0520(1001GU1001H100050406)FROM WESTONARIA FORBES RANK, LOAD, TURN LEFT INTO FORBES STREET, THEN LEFT INTO CONDRINGTON STREET, THEN RIGHT OVER THE RAILWAY CROSSING, PROCEED AND TURN LEFT INTO VANDERBIJL STREET, PROCEED STRAIGHT TO VENTERPOST MINE, DROP OFF AND LOAD, THEN PROCEED TO VENTERPOST TOWNSHIP, DROP OFF AND LOAD. AND RETURN THE SAME ROUTE.
- 7.1.1.2 WESTONARIA MAIN TAXI RANK (EDWARD STREET) (Origin), COOKE 3 MINE TAXI RANK (Destination) -GPWRDMGWTS0527(1001GU1001HB10050405)FROM WESTONARIA EDWARD STREET MAIN TAXI RANK, LOAD, TURN RIGHT FORBES STREET, PROCEED AND TURN LEFT INTO VAN REEBIEK STREET, TURN LEFT INTO NEPTUNUS STREET, TURN RIGHT INTO R28, TURN LEFT INTO N12, PROCEED PASS SIMUNYE EXT 4, TURN LEFT INTO COOK SECTION PRIVATE RD, PROCEED ACROSS RAILWAY LINE, PROCEED AND ENTER COOK 3 MINE TAXI RANK, DROP OFF AND LOAD. RETURN THE SAME ROUTE

- 7.1.1.2 BEKKERSDAL MAIN TAXI RANK KHOMO-EA-HLABA (Origin), LEEUDOORN MINE TAXI RANK (Destination) -GPWRDMGWTS0511(1001H51001GY00051613)FROM BEKKERSDAL MAIN TAXI RANK, LOAD, TURN RIGHT INTO KHOMO-EA-HLABA STREET, PROCEED TO R28 ROAD, TURN LEFT INTO R28, THEN TURN RIGHT INTO N12, LEADING TO POTCHEFSTROOM, THEN TURN LEFT INTO A PRIVATE ROAD, DROP OFF AND LOAD, PROCEED PASS GLENHARVIE, THEN TURN RIGHT INTO A PRIVATE ROAD LEADING TO LEEUDORN MINE TAXI RANK DROP OFF AND LOAD AND RETURN THE SAME ROUTE.
- 7.1.1.2 WESTONARIA MAIN TAXI RANK (DAVIES STREET) (Origin), RANDFONTEIN STATION MAIN TAXI RANK (Destination) - GPWRDMGWTS0526(1001GT1001G110050407)FROM FORBES STREET TAXI RANK, LOAD, PROCEED INTO FORBES STREET, PROCEED INTO BOTHA STREET, PROCEED UP TO EDWARDS STREET, TURN RIGHT INTO R28, PROCEED TO PEZVALLEY ROAD, DROP OFF, PROCEED TO SEGAETSHO ROAD DROP OFF, PROCEED TO NGQONYELA STREET, DROP OFF, PROCEED TO FOUR-WAY STOP, DROP OFF, PROCEED TO MAIN REEF ROAD IN RANDFONTEIN, TURN LEFT INTO TWEEDE STREET, TURN RIGHT INTO VILLAGE STREET, DROP OFF, PROCEED TO SUTHERLAND STREET, TURN LEFT INTO RANDFONTEIN STATION TAXI RANK, DROP OFF AND LOAD AND RETURN THE SAME ROUTE.
- 7.1.1.2 WESTONARIA MAIN TAXI RANK (DAVIES STREET) (Origin), LIBANON MINE TAXI RANK (Destination) -GPWRDMGWTS0514(1000VO1001GZ00051614)FROM WESTONARIA DAVIES STREET TAXI RANK, LOAD, TURN LEFT INTO PRESIDENT STYN STREET, TURN RIGHT INTO BOTHA STREET WHICH JOINS BRIDGES STREET, THEN PROCEED STRAIGHT TO LIBANON MINE TAXI RANK. DROP OFF AND LOAD. AND RETURN THE SAME ROUTE
- 7.1.1.3 WESTONARIA MAIN TAXI RANK (DAVIES STREET) (Origin), CARLETONVILLE MAIN TAXI RANK (Destination) -GPWRDMGWTS0528(1000VO10000M10051617)FROM DAVIES STREET TAXI RANK, LOAD, PROCEED INTO ALLEN STREET, TURN RIGHT INTO BOTHA STREET, TURN LEFT INTO LIBANON GOLD MINE PRIVATE ROAD, THEN TURN RIGHT INTO N12 (JOHANNESBURG-POTCHEFSTROOM ROAD), THEN TURN RIGHT INTO R501, PROCEED PASS COROBRICK, DROP OFF, PROCEED TO EAST-DRIEFONTEIN ROAD, DROP OFF, PROCEED TO WEST-DRIEFONTEIN ROAD, DROP OFF, PROCEED TO FOUR WAY STOP, TURN INTO AGNEW STREET, PROCEED OVER RAILWAY LINE INTO AGATE STREET,PROCEED PASS ANNAN ROAD, THEN TURN INTO ONYX AVENUE, THEN TURN LEFT INTO CARLETONVILLE TAXI RANK, DROP OFF AND LOAD. AND BACK SAME ROUTE.
- 7.1.1.3 BEKKERSDAL MAIN TAXI RANK KHOMO-EA-HLABA (Origin), POORTJIE MAIN TAXI RANK (Destination) -GWRDMGWTS0539(1001H51001H000050377)FROM BEKKERSDAL KHOMO-EA-HLABA TAXI RANK, LOAD, TURN LEFT INTO KHOMO-EA-HLABA STREET, PROCEED AND TURN LEFT INTO R28, PROCEED PASS FOURWAY STOP (JHB-POTCH), PROCEED ON R28 AND ENTER POORTJIE MAIN TAXI RANK, DROP OFF AND LOAD AND BACK USING SAME ROUTE TO BEKKERSDAL VIA WESTONARIA
- 7.1.1.3 BEKKERSDAL MAIN TAXI RANK KHOMO-EA-HLABA (Origin), ELISBURG MINE TAXI RANK (Destination) -GPWRDMGWTS0518(1000141001GW00050379)FROM BEKKERSDAL MAIN RANK INTO KHOMO-EA-HLABA STREET, LOAD; PROCEED TO R28 ROAD, TURN LEFT INTO R28, THEN PROCEED STRAIGHT AND CROSS THE FOUR WAY STOP, DROP OFF AND PICK UP, THEN TURN RIGHT INTO A ROAD WHICH PASSES HILLSHAVEN, THEN TURN LEFT INTO A ROAD LEADING TOWARD THE MINE AND TURN LEFT INTO A PRIVATE MINE ROAD LEADING TO ELISBURG MINE RANK AND RETURN THE SAME ROUTE
- 7.1.1.3 BEKKERSDAL MAIN TAXI RANK KHOMO-EA-HLABA (Origin), LIBANON MINE TAXI RANK (Destination) -GPWRDMGWTS0513(1001H51001GZ00050376)FROM BEKEKRSDAL MAIN RANK, LOAD, TURN LEFT INTO KHOMO-EA-HLABA STREET, PROCEED TO R28 ROAD,TURN LEFT INTO R28, TURN RIGHT INTO VANDERBIJL STREET, TURN LEFT AND PROCEED OVER THE RAIL-WAY CROSSING,THEN TURN RIGHT AND LEFT THEN PROCEED STRAIGHT AND TURN RIGHT INTO BRIDGES STREET, PROCEED STRAIGHT TO LIBANON MINE TAXI RANK, DROP OFF AND LOAD RETURN USING SAME ROUTE BACK TO BEKKERSDAL
- 7.1.1.3 BEKKERSDAL MAIN TAXI RANK KHOMO-EA-HLABA (Origin), KLOOF MINE TAXI RANK (Destination) -GPWRDMGWTS0519(1001H51001GX00050378)FROM BEKKERSDAL MAIN RANK INTO KHOMO-EA-HLABA STREET, LOAD, TURN LEFT INTO R28, PROCEED PAST SIMUNYE SETTLEMENT INTO FOURWAY STOP, THEN TURN RIGHT INTO N12, PROCEED TILL PROTEA, DROP OFF AND LOAD ALONG THE ROAD, PROCEED TILL LIBANON PRIVATE ROAD, DROP OFF AND PICK UP ALONG THE ROAD, PROCEED AND TURN LEFT INTO GLENHARVIE PRIVATE ROAD, PROCEED AND TURN LEFT INTO BARNSKLOOF DRIVE, DROP OFF AND PICK UP NEXT TO TOTAL GARAGE, PROCEED AND DROP OFF ALONG THE ROAD TILL STOP SIGN, THEN TURN LEFT INTO WATERSKLOOF STREET, PROCEED PASSING FOUR-WAY STOP, TURN RIGHT INTO BLOMSKLOOF STREET, DROP OFF AND PICK UP AT SPAR, PROCEED AND TURN RIGHT INTO DEVILLIERS KLOOF STREET, DROP OFF AND PICK UP TILL T-JUNCTION, TURN LEFT INTO PROTEA STREET, PROCEED AND DROP OFF/PICK UP TILL PINE STREET AND RETURN THE SAME ROUTE, TURN LEFT INTO GLENHARVIE/KLOOF PRIVATE ROAD,

14

CONTINUES ON PAGE 162—PART 2



PROCEED PASS KLOOF MINE OFFICES, DROP OFF AND PICK UP ALONG THE ROAD, PROCEED TO THREE WAY STOP AND TURN LEFT INTO KLOOF MINE TAXI RANK, DROP OFF AND LOAD AND BACK THE SAME ROUTE.

1) AOGPGP011032 5	9 2) CA `XINZI 5103145668080	3) P 26 SPOKE TOWN, BEKKERSDAL, WESTONARIA, 1780 GREATER WESTONARIA TRANSPORT SERVICES
4) not available	New OL	5) 1 x 13 (Seating)
6)		Gazette Number: WR30 (18 Apr 2012)

7.1.) Proposed List of Routes

7.1.1.) Minibus taxi-type service

7.1.1.1. BEKKERSDAL MAIN TAXI RANK KHOMO-EA-HLABA (Origin), POORTJIE MAIN TAXI RANK (Destination) -GWRDMGWTS0539(1001H51001H000050377)FROM BEKKERSDAL KHOMO-EA-HLABA TAXI RANK, LOAD, TURN LEFT INTO KHOMO-EA-HLABA STREET, PROCEED AND TURN LEFT INTO R28, PROCEED PASS FOURWAY STOP (JHB-POTCH), PROCEED ON R28 AND ENTER POORTJIE MAIN TAXI RANK, DROP OFF AND LOAD AND BACK USING SAME ROUTE TO BEKKERSDAL VIA WESTONARIA

- 7.1.1.2. BEKKERSDAL MAIN TAXI RANK KHOMO-EA-HLABA (Origin), KLOOF MINE TAXI RANK (Destination) -GPWRDMGWTS0519(1001H51001GX00050378)FROM BEKKERSDAL MAIN RANK INTO KHOMO-EA-HLABA STREET, LOAD, TURN LEFT INTO R28, PROCEED PAST SIMUNYE SETTLEMENT INTO FOURWAY STOP, THEN TURN RIGHT INTO N12, PROCEED TILL PROTEA, DROP OFF AND LOAD ALONG THE ROAD, PROCEED TILL LIBANON PRIVATE ROAD, DROP OFF AND PICK UP ALONG THE ROAD, PROCEED AND TURN LEFT INTO GLENHARVIE PRIVATE ROAD, PROCEED AND TURN LEFT INTO BARNSKLOOF DRIVE, DROP OFF AND PICK UP NEXT TO TOTAL GARAGE, PROCEED AND DROP OFF ALONG THE ROAD TILL STOP SIGN, THEN TURN LEFT INTO WATERSKLOOF STREET, PROCEED PASSING FOUR-WAY STOP, TURN RIGHT INTO BLOMSKLOOF STREET, DROP OFF AND PICK UP AT SPAR, PROCEED AND TURN RIGHT INTO DEVILLIERS KLOOF STREET, DROP OFF AND PICK UP AT SPAR, PROCEED AND TURN LEFT INTO GLENHARVIE/KLOOF STREET, DROP OFF AND PICK UP TILL T-JUNCTION, TURN LEFT INTO PROTEA STREET, PROCEED AND DROP OFF/PICK UP TILL PINE STREET AND RETURN THE SAME ROUTE, TURN LEFT INTO GLENHARVIE/KLOOF PRIVATE ROAD, PROCEED PASS KLOOF MINE OFFICES, DROP OFF AND PICK UP ALONG THE ROAD, PROCEED TO THREE WAY STOP AND TURN LEFT INTO KLOOF MINE TAXI RANK, DROP OFF AND LOAD AND BACK THE SAME ROUTE.
- 7.1.1.3. WESTONARIA MAIN TAXI RANK (DAVIES STREET) (Origin), CARLETONVILLE MAIN TAXI RANK (Destination) -GPWRDMGWTS0528(1000VO10000M10051617)FROM DAVIES STREET TAXI RANK, LOAD, PROCEED INTO ALLEN STREET, TURN RIGHT INTO BOTHA STREET, TURN LEFT INTO LIBANON GOLD MINE PRIVATE ROAD, THEN TURN RIGHT INTO N12 (JOHANNESBURG-POTCHEFSTROOM ROAD), THEN TURN RIGHT INTO R501, PROCEED PASS COROBRICK, DROP OFF, PROCEED TO EAST-DRIEFONTEIN ROAD, DROP OFF, PROCEED TO WEST-DRIEFONTEIN ROAD, DROP OFF, PROCEED TO FOUR WAY STOP, TURN INTO AGNEW STREET, PROCEED OVER RAILWAY LINE INTO AGATE STREET, PROCEED PASS ANNAN ROAD, THEN TURN INTO ONYX AVENUE, THEN TURN LEFT INTO CARLETONVILLE TAXI RANK, DROP OFF AND LOAD. AND BACK SAME ROUTE.
- 7.1.1.4. BEKKERSDAL MAIN TAXI RANK KHOMO-EA-HLABA (Origin), LEEUDOORN MINE TAXI RANK (Destination) -GPWRDMGWTS0511(1001H51001GY00051613)FROM BEKKERSDAL MAIN TAXI RANK, LOAD, TURN RIGHT INTO-KHOMO-EA-HLABA STREET, PROCEED TO R28 ROAD, TURN LEFT INTO R28, THEN TURN RIGHT INTO N12, LEADING TO POTCHEFSTROOM, THEN TURN LEFT INTO A PRIVATE ROAD, DROP OFF AND LOAD, PROCEED PASS GLENHARVIE, THEN TURN RIGHT INTO A PRIVATE ROAD LEADING TO LEEUDORN MINE TAXI RANK DROP OFF AND LOAD AND RETURN THE SAME ROUTE.
- 7.1.1.5. WESTONARIA MAIN TAXI RANK (DAVIES STREET) (Origin), LIBANON MINE TAXI RANK (Destination) -GPWRDMGWTS0514(1000VO1001GZ00051614)FROM WESTONARIA DAVIES STREET TAXI RANK, LOAD, TURN LEFT INTO PRESIDENT STYN STREET, TURN RIGHT INTO BOTHA STREET WHICH JOINS BRIDGES STREET, THEN PROCEED STRAIGHT TO LIBANON MINE TAXI RANK. DROP OFF AND LOAD. AND RETURN THE SAME ROUTE
- 7.1.1.6. WESTONARIA MAIN TAXI RANK (DAVIES STREET) (Origin), VENTERSPOST AND TOWNSHIP PICK UP POINT NEXT TO POST OFFICE (Destination) - GPWRDMGWT\$0520(1001GU1001H100050406)FROM WESTONARIA FORBES RANK, LOAD, TURN LEFT INTO FORBES STREET, THEN LEFT INTO CONDRINGTON STREET, THEN RIGHT OVER THE RAILWAY CROSSING, PROCEED AND TURN LEFT INTO VANDERBIJL STREET, PROCEED STRAIGHT TO VENTERPOST MINE, DROP OFF AND LOAD, THEN PROCEED TO VENTERPOST TOWNSHIP, DROP OFF AND LOAD. AND RETURN THE SAME ROUTE.

- 7.1.1.7. WESTONARIA MAIN TAXI RANK (DAVIES STREET) (Origin), RANDFONTEIN STATION MAIN TAXI RANK (Destination) - GPWRDMGWTS0526(1001GT1001G110050407)FROM FORBES STREET TAXI RANK, LOAD, PROCEED INTO FORBES STREET, PROCEED INTO BOTHA STREET, PROCEED UP TO EDWARDS STREET, TURN RIGHT INTO R28, PROCEED TO PEZVALLEY ROAD, DROP OFF, PROCEED TO SEGAETSHO ROAD DROP OFF, PROCEED TO NGQONYELA STREET, DROP OFF, PROCEED TO FOUR-WAY STOP, DROP OFF, PROCEED TO MAIN REEF ROAD IN RANDFONTEIN, TURN LEFT INTO TWEEDE STREET, TURN RIGHT INTO VILLAGE STREET, DROP OFF, PROCEED TO SUTHERLAND STREET, TURN LEFT INTO RANDFONTEIN STATION TAXI RANK, DROP OFF AND LOAD AND RETURN THE SAME ROUTE.
- 7.1.1.8. WESTONARIA MAIN TAXI RANK (EDWARD STREET) (Origin), COOKE 3 MINE TAXI RANK (Destination) -GPWRDMGWTS0527(1001GU1001HB10050405)FROM WESTONARIA EDWARD STREET MAIN TAXI RANK, LOAD, TURN RIGHT FORBES STREET, PROCEED AND TURN LEFT INTO VAN REEBIEK STREET, TURN LEFT INTO NEPTUNUS STREET, TURN RIGHT INTO R28, TURN LEFT INTO N12, PROCEED PASS SIMUNYE EXT 4, TURN LEFT INTO COOK SECTION PRIVATE RD, PROCEED ACROSS RAILWAY LINE, PROCEED AND ENTER COOK 3 MINE TAXI RANK, DROP OFF AND LOAD. RETURN THE SAME ROUTE
- 7.1.1.9. WESTONARIA MAIN TAXI RANK (DAVIES STREET) (Origin), ELISBURG MINE TAXI RANK (Destination) -GPWRDMGWTS0509(1000VO1001GW00050402)FROM WESTONARIA DAVIES STREET RANK, LOAD, PROCEED INTO PRESIDENT STREET, PROCEED INTO VAN RIEBEECK STREET, PROCEED INTO NEPTUNUS STREET, THEN TURN RIGHT INTO R28, PROCEED PASS FOUR WAY STOP, DROP OFF AND PICK UP ALONG R28, PROCEED INTO R28 ROAD LEADING TO VEREENIGING, THEN TURN RIGHT INTO A PRIVATE ROAD PASSING HILLSHAVEN, DROP OFF AND PICK UP, THEN PROCEED INTO D1520 ROAD, TURN LEFT INTO A PRIVATE ROAD LEADING TO ELISBURG MINE TAXI RANK. DROP OFF AND LOAD AND RETURN THE SAME ROUTE.
- 7.1.1.1 WESTONARIA MAIN TAXI RANK (DAVIES STREET) (Origin), KLOOF MINE TAXI RANK (Destination) -GPWRDMGWTS0510(1000VO1001GX00050404)FROM WESTONARIA DAVIES STREET TAXI RANK, LOAD, TURN LEFT INTO PRESIDENT STYN STREET, TURN RIGHT INTO VAN RIEBEECK STREET, TURN RIGHT INTO JAN BLIGNAUT STREET, THEN TURN RIGHT INTO N12 LEADING TO POTCHEFSTROOM, THEN TURN LEFT INTO A PRIVATE ROAD, DROP OFF AND PICK UP, TURN LEFT INTO BURNSKLOOF DRIVE, DROP OFF NEXT TO TOTAL GARAGE, PROCEED AND TURN LEFT INTO WATERKLOOF STREET, PROCEED PASS FOURWAY STOP, TURN RIGHT INTO BLOMSKLOOF DRIVE, PROCEED AND DROP OFF, AND PICK UP AT SPAR, PROCEED AND TURN RIGHT INTO DE VILLIERSKLOOF STREET, DROP OFF, PROCEED AND TURN LEFT INTO PROTEA AVENUE, DROP OFF, TURN BACK AT PINE STREET AND RETURN ALONG PROTEA AVENUE, TURN LEFT INTO GLENHARVIE ROAD, PROCEED PASS KLOOF MINE MAIN OFFICES, PROCEED AND TURN LEFT NEXT TO THE KLOOF OLD POST OFFICES, PROCEED AND TURN RIGHT INTO THE MINE MAIN GATE, PROCEED INTO THE MINE TAXI RANK, DROP OFF AND LOAD.RETURN THE SAME ROUTE
- 7.1.1.1 WESTONARIA MAIN TAXI RANK (DAVIES STREET) (Origin), LENASIA & BARA STATION MAIN TAXI RANK (TRADE ROUTE MALL) (Destination) GPWRDMGWTS0522(1000VO1001H300050403)FROM WESTONARIA DAVIES STREET RANK, LOAD, PROCEED INTO PRESIDENT STREET, PROCEED INTO VAN RIEBEECK STREET, PROCEED INTO NEPUTUNUS STREET, TURN RIGHT INTO R28, THEN LEFT INTO N12, PROCEED TO ZUURBEKOM GARAGE, DROP OFF AND LOAD, PROCEED INTO R558, LEADING TO LENASIA, PROCEED OVER THE RAILWAY CROSSING, PROCEED TO TRADE ROUTE MALL MAIN RANK, DROP OFF BACK, RETURN BACK TO N12 LEADING TO JOHANNESBURG, THEN TURN LEFT INTO OLD POTCHEFSTROOM ROAD, PROCEED TO PROTEA GARDEN MALL, DROP OFF, PROCEED TO MOROKA POLICE STATION, DROP OFF ALONG THE ROAD, PROCEED TO PINVILLE, DROP OFF ALONG THE ROAD , PROCEED TO BARAGWANATH TAXI RANK, DROP OFF AND LOAD. AND RETURN THE SAME ROUTE
- 7.1.1.1 WESTONARIA MAIN TAXI RANK (DAVIES STREET) (Origin), POORTJIE MAIN TAXI RANK (Destination) -GPWRDMGWTS0515(1000VO1001H000050400)FROM WESTONARIA DAVIES STREET RANK, LOAD, PROCEED INTO PRESIDENT STREET, PROCEED INTO NEPTUNUS STREET, THEN TURN RIGHT INTO R28, PROCEED PASS FOUR WAY STOP, ALONG R28 DROP OFF, PROCEED TO ENGEN GARAGE DROP OFF AND PICK UP, PROCEED TO JACHFONTEIN, DROP OFF AND PICK UP, PROCEED AND TURN LEFT INTO A ROAD LEADING TO POORTJIE MAIN RANK, DROP OFF AND LOAD AND RETURN THE SAME ROUTE
- 7.1.1.1 BEKKERSDAL MAIN TAXI RANK KHOMO-EA-HLABA (Origin), WESTERN AREAS MINE MAIN TAXI RANK (Destination) - GPWRDMGWTS0538(1000VO1001GV00050401)FROM BEKKERSDAL MAIN TAXI RANK, LOAD, TURN LEFT INTO KHOMO-EA-HLABA STREET, TURN LEFT INTO R28, PROCEED PAST SIMUNYE SETTLEMENT, TURN LEFT INTO N12, THEN TURN RIGHT INTO PRIVATE ROAD LEADING TO WESTERN AREAS MINE TAXI RANK, DROP OFF AND LOAD. AND RETURN THE SAME ROUTE

- 7.1.1.1 BEKKERSDAL MAIN TAXI RANK KHOMO-EA-HLABA (Origin), RANDFONTEIN STATION MAIN TAXI RANK (Destination) - GPWRDMGWTS0525(1000141001G110050398)FROM KHOMO-EA-HLABA STREET, LOAD, TURN RIGHT INTO R28 TO RANDFONTEIN, PROCEED TO PELZVALLEY ROAD, DROP OFF AND PICK UP ALONG THE ROAD, PROCEED TO SEGAETSHO ROAD, DROP OFF AND PICK UP, PROCEED TO NGQONYELA STREET, DROP OFF AND PICK UP, PROCEED TO FOUR WAY STOP, DROP OFF, PROCEED TO RANDFONTEIN MAIN REEF ROAD, TURN LEFT INTO TWEEDE STREET, AND TURN RIGHT INTO VILLAGE STREET, DROP OFF, PROCEED TO SUTHERLAND STREET, TURN LEFT AND ENTER RANDFONTEIN STATION MAIN TAXI RANK, DROP OFF AND LOAD AND RETURN SAME ROUTE.
- 7.1.1.1 WESTONARIA MAIN TAXI RANK (DAVIES STREET) (Origin), LEEUDOORN MINE TAXI RANK (Destination) -GPWRDMGWTS0512(1000VO1001GY00050399)FROM WESTONARIA DAVIES STREET MAIN RANK, LOAD, TURN LEFT INTO PRESIDENT STEIN STREET, PROCEED AND TURN RIGHT INTO VAN BIEBEEK STREET, TURN RIGHT INTO JAN BLIGNAUT ROAD, PROCEED AND JOIN N12 LEADING TO POTCEFSTROOM, THEN TURN LEFT INTO A PRIVATE ROAD, DROP OFF AND LOAD, PROCEED PASS GLENHARVIE, THEN TURN RIGHT INTO A PRIVATE ROAD LEADING TO LEEUDORN MINE TAXI RANK, DROP OFF AND LOAD AND RETURN THE SAME ROUTE
- 7.1.1.1 BEKKERSDAL MAIN TAXI RANK KHOMO-EA-HLABA (Origin), CARLETONVILLE MAIN TAXI RANK (Destination) -GPWRDMGWTS0529(10001410000M10050393)FROM BEKKERSDAL TAXI RANK ON KHOMO-EA-HLABA STREET, LOAD, TURN LEFT INTO R28, PROCEED PAST SIMUNYE SETTLEMENT UNTIL FOURWAY STOP (JOHANNESBURG-POTCHEFSTROOM). TURN RIGHT INTO N12 WEST, PROCEED AND TURN RIGHT INTO R501, PROCEED TO COROBRICK, DROP OFF, PROCEED TO EAST-DRIEFONTEIN ROAD, DROP OFF, PROCEED TO WEST-DRIEFONTEIN ROAD, DROP OFF, PROCEED TO FOURWAY STOP, TURN RIGHT INTO AGNEW ROAD, PROCEED OVER RAILWAY LINE INTO AGATE STREET, PROCEED PASS ANNAN ROAD, THEN TURN INTO ONXY AVENUE, AND THEN TURN LEFT INTO CARLETONVILLE TAXI RANK, DROP OFF AND LOAD AND BACK THE SAME ROUTE
- 7.1.1.1 BEKKERSDAL MAIN TAXI RANK KHOMO-EA-HLABA (Origin), MACHAENENG TAXI RANK (Destination) -GPWRDMGWTS0547(1000141001H800050395)FROM BEKKERSDAL TAXI RANK, LOAD, TURN LEFT INTO KHOMO-EA-HLABA STREET, PROCEED AND TURN LEFT INTO R28 TO VEREENIGING, PROCEED AND PASS THE JHB-POTCH FOUR-WAY STOP. PROCEED ON R28 AND TURN LEFT INTO GOLDEN HIGHWAY, AND TURN RIGHT INTO EVATON. COLLECT HAWKERS FROM THE FOLLOWING ADDRESS – 293 AVENDAL RD, 276 BATES ROAD, 293 WEST ROAD, 380 AVONDAL ROAD, 277 AVONDAL RD BACK THE SAME ROUTE
- 7.1.1.1 WESTONARIA MAIN TAXI RANK (FORGES STREET) (Origin), RANDFONTEIN STATION MAIN TAXI RANK (Destination) - GPWRDMGWTS0501(1001GT1001G110050397)FROM WESTONARIA FORBES STREET MAIN TAXI RANK, LOAD, PROCEED INTO FORBES STREET, PROCEED INTO BOTHA STREET, PROCEED TO EDWARD STREET, PROCEED INTO R28, DROP-OFF AND LOAD NEXT TO SEGAETSHO ROAD, PROCEED TO NGQONYELA STREET, DROP -OFF AND PICK UP, PROCEED TO FOUR WAYS STOP, DROP OFF, PROCEED TO RANDFONTEIN MAIN REEF ROAD AND THEN TURN LEFT INTO TWEEDE STREET, TURN RIGHT INTO VILLAGE STREET, DROP OFF, PROCEED TO SUTHERLAND STREET, TURN RIGHT INTO RANDFONTEIN STATION MAIN TAXI RANK, DROP OFF AND LOAD. RETURN THE SAME ROUTE
- 7.1.1.1 BEKKERSDAL MAIN TAXI RANK KHOMO-EA-HLABA (Origin), JOHANNESBURG WANDERES MAIN RANK (Destination) - GPWRDMGWTS0524(1000141001H600050394)FROM BEKKERSDAL TAXI RANK, LOAD, PROCEED INTO KHOMO-EA-HLABA STREET, PROCEED PASS BEKKERSDAL WEST CLINIC UNTIL STOP SIGN, TURN RIGHT INTO R28. AT THE FOUR-WAY STOP, TURN LEFT INTO N12, PROCEED PASS ZUURBEKOM GARAGE, DROP OFF AND PICK UP, PROCEED TO LENZ N12 ROBOT, DROP OFF ALONG THE ROAD, PROCEED PASS THE SOWETO TURN-OFF, PROCEED ON N12, TURN LEFT INTO M2 EAST AND THEN TURN INTO RISSIK STREET. TURN RIGHT INTO BREE STREET AND THEN TURN LEFT INTO WANDERERS STREET, PROCEED AND ENTER WANDERES TAXI RANK. DROP OFF AND LOAD AND BACK THE SAME ROUTE.
- 7.1.1.2 BEKKERSDAL MAIN TAXI RANK KHOMO-EA-HLABA (Origin), COOKE 1, 2,3 & DOORNKOP MINE TAXI RANK (Destination) - GPWRDMGWTS0530(1000141001HA10050389)FROM BEKKERSDAL MAIN RANK, LOAD, TURN LEFT INTO KHOMO-EA-HLABA STREET, TURN LEFT INTO PANYA-PANYA STREET, THEN PROCEED TOWARDS THE NORTH-WEST, EXIT INTO THE ROAD BETWEEN R28 & R559, THEN TURN RIGHT INTO COOKE 2 MINE RANK, DROP OFF AND LOAD, PROCEED TO COOKE 3 MINE RANK, DROP OFF AND LOAD,PROCEED TO COOKE 1 MINE RANK, DROP OFF AND LOAD,RETURN BACK TO R559, PROCEED AND TURN LEFT INTO R558, PROCEED AND RETURN THE SAME ROUTE TO BEKKERSDAL
- 7.1.1.2 BEKKERSDAL MAIN TAXI RANK KHOMO-EA-HLABA (Origin), WESTERN AREAS MINE MAIN TAXI RANK (Destination) - GPWRDMGWTS0517(1000141001GV00050391)FROM BEKKERSDAL MAIN RANK KHOMO-EA-HLABA 17

STREET, LOAD, TURN LEFT INTO R28 PROCEED, PROCEED PAST SIMUNYE SETTLEMENT, PROCEED TO FOUR WAY STOP, DROP OFF AND LOAD THEN TURN LEFT INTO N12, THEN TURN RIGHT INTO A PRIVATE ROAD LEADING STRAIGHT TO WESTERN AREAS MINE TAXI RANK, DROP OFF AND LOAD AND RETURN THE SAME ROUTE

7.1.1.2 BEKKERSDAL MAIN TAXI RANK KHOMO-EA-HLABA (Origin), WESTONARIA MAIN TAXI RANK (EDWARD STREET) (Destination) - GPWRDMGWTS0505(1000141001GU00050392)FROM BEKKERSDAL MAIN TAXI RANK, LOAD, TURN RIGHT INTO KHOMO-EA-HLABA STREET, PROCEED AND TURN LEFT INTO R28, PROCEED AND TURN RIGHT INTO VAN DER BEIJL STREET. DROP OFF AND PICK UP, PROCEED TO GRINAKER, DROP OFF AND PICK UP, THEN TURN LEFT TO RAILWAY CROSSING, THEN TURN RIGHT INTO INDUSTRIAL AREA INTO DARFCALL STREET, PROCEED AND TURN LEFT INTO EDWARD AVENUE, PROCEED AND TURN RIGHT INTO THE WESTONARIA EDWARD STREET TAXI RANK. DROP OFF AND LOAD.

RETURN THE SAM EROUTE

ALTERNATIVELY: FROM R28, DROP OFF AT REAKAGA ROAD, PROCEED AND TURN BACK INTO EDWARD STREET, PROCEED ON EDWARD AND DROP OFF ALONG THE ROAD, PROCEED UNTIL YOU EBTER THE WESTONARION EDWARD STREET TAXI RANK

- 7.1.1.2 BEKKERSDAL MAIN TAXI RANK KHOMO-EA-HLABA (Origin), CARLETONVILLE MAIN TAXI RANK (Destination) -GPWRDMGWTS0535(10001410000M10050385)FROM BEKKERSDAL MAIN RANK, LOAD, TURN LEFT INTO KHOMO-EA-HLABA STREET, PROCEED AND TURN LEFT INTO R28, PROCEED TILL FOUR-WAY STOP (JHB-POTCH), TURN RIGHT INTO N12 WEST, PROCEED AND TURN RIGHT INTO R501, PROCEED UNTIL FOUR-WAY STOP, TURN RIGHT INTO ADNEW STREET, PROCEED OVER RAILWAY LINE INTO AGATE STREET, PROCEED ACROSS ANNAN ROAD, PROCEED INTO ONXY AVENUE, THEN TURN LEFT INTO CARLETONVILLE TAXI RANK, DROP OFF AND LOAD AND BACK THE SAME ROUTE
- 7.1.1.2 BEKKERSDAL MAIN TAXI RANK KHOMO-EA-HLABA (Origin), VENTERSPOST AND TOWNSHIP PICK UP POINT NEXT TO POST OFFICE (Destination) - GPWRDMGWTS0532(1000141001H100050387)FROM BEKKERSDAL MAIN RANK, LOAD, TURN LEFT INTO KHOMO-EA-HLABA STREET, PROCEED STRAIGHT AND PASS THE R28, TURN RIGHT INTO A ROAD LEADING TO VENTERSPOST, PROCEED AND DROP OFF AT STOP SIGN, TURN RIGHT INTO VENTERSPOST PRIVATE ROAD, PROCEED AND ENTER VENTERSPOST TOWNSHIP TEMPORARY TAXI RANK NEXT TO POST OFFICE, DROP OFF AND LOAD. RETURN BACK THE SAME ROUTE
- 7.1.1.2 BEKKERSDAL MAIN TAXI RANK KHOMO-EA-HLABA (Origin), LENASIA & BARA MAIN TAXI RANK (STATRADE ROUTE MALL) (Destination) - GPWRDMGWTS0521(1000141001H200050390)FROM BEKKERSDAL MAIN RANK, RIGHT INTO KHOMO-EA-HLABA STREET, LOAD, THEN TURN LEFT INTO R28, THEN TURN LEFT INTO N12 LEADING TO JOHANNESBURG, THEN TURN RIGHT INTO R558 LEADING TO LENASIA, THEN TURN LEFT AND PROCEED OVER THE RAILWAY CROSSING, PROCEED TO MAIN RANK TRADE ROUTE MALL, DROP OFF, THEN BACK TO N12 LEADING TO JOHANNESBURG, THEN TURN LEFT INTO OLD POTCHEFSTROOM ROAD, STRAIGHT, PASS PROTEA GARDENS MALL, DROP OFF, PROCEED TO MOROKA POLICE STATION, DROP OFF ALONG THE ROAD, PROCEED TO PIMVILLE, DROP OFF, PROCEED TO BARAGWANATH TAXI RANK, DROP OFF AND LOAD AND RETURN THE SAME ROUTE.
- 7.1.1.2 BEKKERSDAL MAIN TAXI RANK KHOMO-EA-HLABA (Origin), LERATON HOSPITAL TAXI RANK (Destination) -GPWRDMGWTS0531(1000141001H910050388)FROM BEKKERSDAL MAIN RANK, LOAD, TURN LEFT INTO KHOMO-EA-HLABA STREET, TURN LEFT INTO PANYA-PANYA STREET, PROCEED TO THE NORTH WEST EXIT, TURN RIGHT INTO THE ROAD BETWEEN R28 & R558, THEN STRAIGHT AND TURN LEFT INTO R559. THEN STRAIGHT AND PASS A FOURWAY STOP, AND LEFT INTO LERATONG HOSPITAL MAIN TAXI RANK, DROP OFF AND LOAD. AND RETURN SAME ROUTE
- 7.1.1.2 BEKKERSDAL MAIN TAXI RANK KHOMO-EA-HLABA (Origin), ELISBURG MINE TAXI RANK (Destination) -GPWRDMGWTS0537(1000141001GW00050386)FROM BEKKERSDAL MAIN RANK, LOAD, TURN LEFT INTO KHOMO-EA-HLABA STREET, PROCEED AND TURN LEFT INTO R28,TURN RIGHT INTO N12, PROCEED STRAIGHT UNTIL TURNING RIGHT INTO ROAD PASSING HILLSHAVEN, TURN LEFT INTO ROAD LEADING TO ELISBURG MINE TAXI RANK, DROP OFF AND LOAD AND RETURN BACK TO BEKKERSDAL PASS WESTONARIA
- 7.1.1.2 BEKKERSDAL MAIN TAXI RANK KHOMO-EA-HLABA (Origin), LIBANON MINE TAXI RANK (Destination) -GPWRDMGWTS0534(1000141001GZ00050383)FROM BEKEKRSDAL MAIN RANK, LOAD, TURN LEFT INTO

KHOMO-EA-HLABA STREET, PROCEED AND TURN LEFT INTO R28, TURN RIGHT INTO VANDERBIJL STREET, TURN LEFT AND PROCEED OVER RAILWAY LINE, TURN RIGHT INTO BRIDGES STREET, THEN PROCEED STRAIGHT TO LIBANON MINE TAXI RANK, DROP OFF AND LOAD RETURN USING SAME ROUTE BACK TO BEKKERSDAL

- 7.1.1.2 WESTONARIA MAIN TAXI RANK (DAVIES STREET) (Origin), WESTERN AREAS MINE MAIN TAXI RANK (Destination) - GPWRDMGWTS0508(1000141001GV00050381)FROM WESTONARIA DAVIES STREET RANK, LOAD, PROCEED INTO PRESIDENT STREET, PROCEED INTO VAN RIEBECK STREET, PROCEED INTO NEPTUNUS STREET, THEN TURN RIGHT INTO R28, PROCEED AND TURN LEFT INTO N12, THEN TURN RIGHT INTO A PRIVATE ROAD LEADING STRAIGHT TO WESTERN AREAS MINE TAXI RANK, DROP OFF AND LOAD AND RETURN THE SAME ROUTE.
- 7.1.1.3 BEKKERSDAL MAIN TAXI RANK KHOMO-EA-HLABA (Origin), KLOOF MINE TAXI RANK (Destination) -GWRDMGWTS0536(1000141001GX00050384)FROM BEKKERSDAL MAIN RANK, LOAD, TURN LEFT INTO KHOMO-EA-HLABA STREET, PROCEED AND TURN LEFT INTO R28, TURN RIGHT INTO N12, THEN TURN LEFT INTO ROAD PASSING GLENHARVIE, THEN TURN LEFT INTO PRIVATE ROAD LEADING STRAIGHT TO KLOOF MINE TAXI RANK, DROP OFF AND LOAD AND RETURN BACK SAME ROUTE
- 7.1.1.3 BEKKERSDAL MAIN TAXI RANK KHOMO-EA-HLABA (Origin), LEEUDOORN MINE TAXI RANK (Destination) -GPWRDMGWTS0533(1000141001GY00050382)FROM BEKKERSDAL MAIN RANK, LOAD, TURN LEFT INTO KHOMO-EA-HLABA STREET, PROCEED AND TURN LEFT INTO R28, THEN TURN RIGHT INTO N12, TURN LEFT INTO PRIVATE ROAD PASSING GLENHARVIE, THEN TURN RIGHT INTO LEEUDORN MINE TAXI RANK, DROP OFF AND LOAD. AND RETURN SAME ROUTE
- 7.1.1.3 BEKKERSDAL MAIN TAXI RANK KHOMO-EA-HLABA (Origin), LIBANON MINE TAXI RANK (Destination) -GPWRDMGWTS0513(1001H51001GZ00050376)FROM BEKEKRSDAL MAIN RANK, LOAD, TURN LEFT INTO KHOMO-EA-HLABA STREET, PROCEED TO R28 ROAD,TURN LEFT INTO R28, TURN RIGHT INTO VANDERBIJL STREET, TURN LEFT AND PROCEED OVER THE RAIL-WAY CROSSING,THEN TURN RIGHT AND LEFT THEN PROCEED STRAIGHT AND TURN RIGHT INTO BRIDGES STREET, PROCEED STRAIGHT TO LIBANON MINE TAXI RANK, DROP OFF AND LOAD RETURN USING SAME ROUTE BACK TO BEKKERSDAL
- 7.1.1.3 BEKKERSDAL MAIN TAXI RANK KHOMO-EA-HLABA (Origin), ELISBURG MINE TAXI RANK (Destination) -GPWRDMGWTS0518(1000141001GW00050379)FROM BEKKERSDAL MAIN RANK INTO KHOMO-EA-HLABA STREET, LOAD; PROCEED TO R28 ROAD, TURN LEFT INTO R28, THEN PROCEED STRAIGHT AND CROSS THE FOUR WAY STOP, DROP OFF AND PICK UP, THEN TURN RIGHT INTO A ROAD WHICH PASSES HILLSHAVEN, THEN TURN LEFT INTO A ROAD LEADING TOWARD THE MINE AND TURN LEFT INTO A PRIVATE MINE ROAD LEADING TO ELISBURG MINE RANK AND RETURN THE SAME ROUTE
- 7.1.1.3 BEKKERSDAL MAIN TAXI RANK KHOMO-EA-HLABA (Origin), POORTJIE MAIN TAXI RANK (Destination) -GPWRDMGWTS0516(1000141001H000050380)FROM BEKKERSDAL MAIN RANK KHOMO-EA-HLABA STREET, LOAD, TURN LEFT INTO R28, PROCEED PAST SIMUNYE SETTLEMENT, PROCEED PASS FOUR WAY STOP, PROCEED ALONG R28 TO ENGEN GARAGE, DROP OFF AND PICK UP, THEN PROCEED STRAIGHT ALONG A ROAD LEADING TO VEREENIGING THEN TURN LEFT INTO A ROAD LEADING TO POORTJIE TAXI RANK, DROP OFF AND LOAD AND RETURN THE SAME ROUTE.

 1) AOGPGP0110433 2) K MNYAMANA 5601055872089	3) 3034 MATHIBE STREET, BEKKERSDAL,
8	WESTONARIA, 1779 GREATER WESTONARIA TRANSPORT SERVICES
4) not available New OL	5) 1 x 15 (Seating)
6)	Gazette Number: WR30 (18 Apr 2012)
7.1.) Proposed List of Routes	

7.1.1.) Minibus taxi-type service

7.1.1.1. BEKKERSDAL MAIN TAXI RANK KHOMO-EA-HLABA (Origin), POORTJIE MAIN TAXI RANK (Destination) -GPWRDMGWTS0516(1000141001H000050380)FROM BEKKERSDAL MAIN RANK KHOMO-EA-HLABA STREET, LOAD, TURN LEFT INTO R28, PROCEED PAST SIMUNYE SETTLEMENT, PROCEED PASS FOUR WAY STOP, PROCEED ALONG R28 TO ENGEN GARAGE, DROP OFF AND PICK UP, THEN PROCEED STRAIGHT ALONG A ROAD LEADING TO VEREENIGING THEN TURN LEFT INTO A ROAD LEADING TO POORTJIE TAXI RANK, DROP OFF AND LOAD AND RETURN THE SAME ROUTE.

- 7.1.1.2. WESTONARIA MAIN TAXI RANK (DAVIES STREET) (Origin), WESTERN AREAS MINE MAIN TAXI RANK (Destination) - GPWRDMGWTS0508(1000141001GV00050381)FROM WESTONARIA DAVIES STREET RANK, LOAD, PROCEED INTO PRESIDENT STREET, PROCEED INTO VAN RIEBECK STREET, PROCEED INTO NEPTUNUS STREET, THEN TURN RIGHT INTO R28, PROCEED AND TURN LEFT INTO N12, THEN TURN RIGHT INTO A PRIVATE ROAD LEADING STRAIGHT TO WESTERN AREAS MINE TAXI RANK, DROP OFF AND LOAD AND RETURN THE SAME ROUTE.
- 7.1.1.3. BEKKERSDAL MAIN TAXI RANK KHOMO-EA-HLABA (Origin), CARLETONVILLE MAIN TAXI RANK (Destination) -GPWRDMGWTS0535(10001410000M10050385)FROM BEKKERSDAL MAIN RANK, LOAD, TURN LEFT INTO KHOMO-EA-HLABA STREET, PROCEED AND TURN LEFT INTO R28, PROCEED TILL FOUR-WAY STOP (JHB-POTCH), TURN RIGHT INTO N12 WEST, PROCEED AND TURN RIGHT INTO R501, PROCEED UNTIL FOUR-WAY STOP, TURN RIGHT INTO ADNEW STREET, PROCEED OVER RAILWAY LINE INTO AGATE STREET, PROCEED ACROSS ANNAN ROAD, PROCEED INTO ONXY AVENUE, THEN TURN LEFT INTO CARLETONVILLE TAXI RANK, DROP OFF AND LOAD AND BACK THE SAME ROUTE
- 7.1.1.4. BEKKERSDAL MAIN TAXI RANK KHOMO-EA-HLABA (Origin), KLOOF MINE TAXI RANK (Destination) -GWRDMGWTS0536(1000141001GX00050384)FROM BEKKERSDAL MAIN RANK, LOAD, TURN LEFT INTO KHOMO-EA-HLABA STREET, PROCEED AND TURN LEFT INTO R28, TURN RIGHT INTO N12, THEN TURN LEFT INTO ROAD PASSING GLENHARVIE, THEN TURN LEFT INTO PRIVATE ROAD LEADING STRAIGHT TO KLOOF MINE TAXI RANK, DROP OFF AND LOAD AND RETURN BACK SAME ROUTE
- 7.1.1.5. BEKKERSDAL MAIN TAXI RANK KHOMO-EA-HLABA (Origin), LEEUDOORN MINE TAXI RANK (Destination) -GPWRDMGWTS0533(1000141001GY00050382)FROM BEKKERSDAL MAIN RANK, LOAD, TURN LEFT INTO KHOMO-EA-HLABA STREET, PROCEED AND TURN LEFT INTO R28, THEN TURN RIGHT INTO N12, TURN LEFT INTO PRIVATE ROAD PASSING GLENHARVIE, THEN TURN RIGHT INTO LEEUDORN MINE TAXI RANK, DROP OFF AND LOAD. AND RETURN SAME ROUTE
- 7.1.1.6. BEKKERSDAL MAIN TAXI RANK KHOMO-EA-HLABA (Origin), LIBANON MINE TAXI RANK (Destination) -GPWRDMGWTS0534(1000141001GZ00050383)FROM BEKEKRSDAL MAIN RANK, LOAD, TURN LEFT INTO KHOMO-EA-HLABA STREET, PROCEED AND TURN LEFT INTO R28, TURN RIGHT INTO VANDERBIJL STREET, TURN LEFT AND PROCEED OVER RAILWAY LINE, TURN RIGHT INTO BRIDGES STREET, THEN PROCEED STRAIGHT TO LIBANON MINE TAXI RANK, DROP OFF AND LOAD RETURN USING SAME ROUTE BACK TO BEKKERSDAL
- 7.1.1.7. BEKKERSDAL MAIN TAXI RANK KHOMO-EA-HLABA (Origin), ELISBURG MINE TAXI RANK (Destination) -GPWRDMGWTS0537(1000141001GW00050386)FROM BEKKERSDAL MAIN RANK, LOAD, TURN LEFT INTO KHOMO-EA-HLABA STREET, PROCEED AND TURN LEFT INTO R28,TURN RIGHT INTO N12, PROCEED STRAIGHT UNTIL TURNING RIGHT INTO ROAD PASSING HILLSHAVEN, TURN LEFT INTO ROAD LEADING TO ELISBURG MINE TAXI RANK, DROP OFF AND LOAD AND RETURN BACK TO BEKKERSDAL PASS WESTONARIA
- 7.1.1.8. BEKKERSDAL MAIN TAXI RANK KHOMO-EA-HLABA (Origin), VENTERSPOST AND TOWNSHIP PICK UP POINT NEXT TO POST OFFICE (Destination) - GPWRDMGWTS0532(1000141001H100050387)FROM BEKKERSDAL MAIN RANK, LOAD, TURN LEFT INTO KHOMO-EA-HLABA STREET, PROCEED STRAIGHT AND PASS THE R28, TURN RIGHT INTO A ROAD LEADING TO VENTERSPOST, PROCEED AND DROP OFF AT STOP SIGN, TURN RIGHT INTO VENTERSPOST PRIVATE ROAD, PROCEED AND ENTER VENTERSPOST TOWNSHIP TEMPORARY TAXI RANK NEXT TO POST OFFICE, DROP OFF AND LOAD. RETURN BACK THE SAME ROUTE
- 7.1.1.9. BEKKERSDAL MAIN TAXI RANK KHOMO-EA-HLABA (Origin), WESTERN AREAS MINE MAIN TAXI RANK (Destination) - GPWRDMGWTS0517(1000141001GV00050391)FROM BEKKERSDAL MAIN RANK KHOMO-EA-HLABA STREET, LOAD,TURN LEFT INTO R28 PROCEED, PROCEED PAST SIMUNYE SETTLEMENT, PROCEED TO FOUR WAY STOP, DROP OFF AND LOAD THEN TURN LEFT INTO N12, THEN TURN RIGHT INTO A PRIVATE ROAD LEADING STRAIGHT TO WESTERN AREAS MINE TAXI RANK, DROP OFF AND LOAD AND RETURN THE SAME ROUTE
- 7.1.1.1 BEKKERSDAL MAIN TAXI RANK KHOMO-EA-HLABA (Origin), LENASIA & BARA MAIN TAXI RANK (STATRADE ROUTE MALL) (Destination) - GPWRDMGWTS0521(1000141001H200050390)FROM BEKKERSDAL MAIN RANK, RIGHT INTO KHOMO-EA-HLABA STREET, LOAD, THEN TURN LEFT INTO R28, THEN TURN LEFT INTO N12 LEADING TO JOHANNESBURG, THEN TURN RIGHT INTO R558 LEADING TO LENASIA, THEN TURN LEFT AND

PROCEED OVER THE RAILWAY CROSSING, PROCEED TO MAIN RANK TRADE ROUTE MALL, DROP OFF, THEN BACK TO N12 LEADING TO JOHANNESBURG, THEN TURN LEFT INTO OLD POTCHEFSTROOM ROAD, STRAIGHT, PASS PROTEA GARDENS MALL, DROP OFF, PROCEED TO MOROKA POLICE STATION, DROP OFF ALONG THE ROAD, PROCEED TO PIMVILLE, DROP OFF, PROCEED TO BARAGWANATH TAXI RANK, DROP OFF AND LOAD AND RETURN THE SAME ROUTE.

7.1.1.1 BEKKERSDAL MAIN TAXI RANK KHOMO-EA-HLABA (Origin), LERATON HOSPITAL TAXI RANK (Destination) -GPWRDMGWTS0531(1000141001H910050388)FROM BEKKERSDAL MAIN RANK, LOAD, TURN LEFT INTO KHOMO-EA-HLABA STREET, TURN LEFT INTO PANYA-PANYA STREET, PROCEED TO THE NORTH WEST EXIT, TURN RIGHT INTO THE ROAD BETWEEN R28 & R558, THEN STRAIGHT AND TURN LEFT INTO R559. THEN STRAIGHT AND PASS A FOURWAY STOP, AND LEFT INTO LERATONG HOSPITAL MAIN TAXI RANK, DROP OFF AND LOAD.

AND RETURN SAME ROUTE

- 7.1.1.1 BEKKERSDAL MAIN TAXI RANK KHOMO-EA-HLABA (Origin), COOKE 1, 2,3 & DOORNKOP MINE TAXI RANK (Destination) - GPWRDMGWTS0530(1000141001HA10050389)FROM BEKKERSDAL MAIN RANK, LOAD, TURN LEFT INTO KHOMO-EA-HLABA STREET, TURN LEFT INTO PANYA-PANYA STREET, THEN PROCEED TOWARDS THE NORTH-WEST, EXIT INTO THE ROAD BETWEEN R28 & R559, THEN TURN RIGHT INTO COOKE 2 MINE RANK, DROP OFF AND LOAD, PROCEED TO COOKE 3 MINE RANK, DROP OFF AND LOAD,PROCEED TO COOKE 1 MINE RANK, DROP OFF AND LOAD,RETURN BACK TO R559, PROCEED AND TURN LEFT INTO R558, PROCEED AND RETURN THE SAME ROUTE TO BEKKERSDAL
- 7.1.1.1 BEKKERSDAL MAIN TAXI RANK KHOMO-EA-HLABA (Origin), WESTONARIA MAIN TAXI RANK (EDWARD STREET) (Destination) - GPWRDMGWTS0505(1000141001GU00050392)FROM BEKKERSDAL MAIN TAXI RANK, LOAD, TURN RIGHT INTO KHOMO-EA-HLABA STREET, PROCEED AND TURN LEFT INTO R28, PROCEED AND TURN RIGHT INTO VAN DER BEIJL STREET. DROP OFF AND PICK UP, PROCEED TO GRINAKER, DROP OFF AND PICK UP, THEN TURN LEFT TO RAILWAY CROSSING, THEN TURN RIGHT INTO INDUSTRIAL AREA INTO DARFCALL STREET, PROCEED AND TURN LEFT INTO EDWARD AVENUE, PROCEED AND TURN RIGHT INTO THE WESTONARIA EDWARD STREET TAXI RANK. DROP OFF AND LOAD.

RETURN THE SAM EROUTE

ALTERNATIVELY: FROM R28, DROP OFF AT REAKAGA ROAD, PROCEED AND TURN BACK INTO EDWARD STREET, PROCEED ON EDWARD AND DROP OFF ALONG THE ROAD, PROCEED UNTIL YOU EBTER THE WESTONARION EDWARD STREET TAXI RANK

- 7.1.1.1 BEKKERSDAL MAIN TAXI RANK KHOMO-EA-HLABA (Origin), CARLETONVILLE MAIN TAXI RANK (Destination) -GPWRDMGWTS0529(10001410000M10050393)FROM BEKKERSDAL TAXI RANK ON KHOMO-EA-HLABA STREET, LOAD, TURN LEFT INTO R28, PROCEED PAST SIMUNYE SETTLEMENT UNTIL FOURWAY STOP (JOHANNESBURG-POTCHEFSTROOM). TURN RIGHT INTO N12 WEST, PROCEED AND TURN RIGHT INTO R501, PROCEED TO COROBRICK, DROP OFF, PROCEED TO EAST-DRIEFONTEIN ROAD, DROP OFF, PROCEED TO WEST-DRIEFONTEIN ROAD, DROP OFF, PROCEED TO FOURWAY STOP, TURN RIGHT INTO AGNEW ROAD, PROCEED OVER RAILWAY LINE INTO AGATE STREET, PROCEED PASS ANNAN ROAD, THEN TURN INTO ONXY AVENUE, AND THEN TURN LEFT INTO CARLETONVILLE TAXI RANK, DROP OFF AND LOAD AND BACK THE SAME ROUTE
- 7.1.1.1 WESTONARIA MAIN TAXI RANK (FORGES STREET) (Origin), RANDFONTEIN STATION MAIN TAXI RANK (Destination) - GPWRDMGWTS0501(1001GT1001G110050397)FROM WESTONARIA FORBES STREET MAIN TAXI RANK, LOAD, PROCEED INTO FORBES STREET, PROCEED INTO BOTHA STREET, PROCEED TO EDWARD STREET, PROCEED INTO R28, DROP-OFF AND LOAD NEXT TO SEGAETSHO ROAD, PROCEED TO NGQONYELA STREET, DROP -OFF AND PICK UP, PROCEED TO FOUR WAYS STOP, DROP OFF, PROCEED TO RANDFONTEIN MAIN REEF ROAD AND THEN TURN LEFT INTO TWEEDE STREET, TURN RIGHT INTO VILLAGE STREET, DROP OFF, PROCEED TO SUTHERLAND STREET, TURN RIGHT INTO RANDFONTEIN STATION MAIN TAXI RANK, DROP OFF AND LOAD. RETURN THE SAME ROUTE
- 7.1.1.1 BEKKERSDAL MAIN TAXI RANK KHOMO-EA-HLABA (Origin), RANDFONTEIN STATION MAIN TAXI RANK (Destination) - GPWRDMGWTS0525(1000141001G110050398)FROM KHOMO-EA-HLABA STREET, LOAD, TURN RIGHT INTO R28 TO RANDFONTEIN, PROCEED TO PELZVALLEY ROAD, DROP OFF AND PICK UP ALONG THE ROAD, PROCEED TO SEGAETSHO ROAD, DROP OFF AND PICK UP, PROCEED TO NGQONYELA STREET, DROP OFF AND PICK UP, PROCEED TO FOUR WAY STOP, DROP OFF, PROCEED TO RANDFONTEIN MAIN REEF ROAD, TURN LEFT INTO TWEEDE STREET, AND TURN RIGHT INTO VILLAGE STREET, DROP OFF, PROCEED TO SUTHERLAND STREET, TURN LEFT AND ENTER RANDFONTEIN STATION MAIN TAXI RANK, DROP OFF

AND LOAD AND RETURN SAME ROUTE.

- 7.1.1.1 BEKKERSDAL MAIN TAXI RANK KHOMO-EA-HLABA (Origin), JOHANNESBURG WANDERES MAIN RANK (Destination) - GPWRDMGWTS0524(1000141001H600050394)FROM BEKKERSDAL TAXI RANK, LOAD, PROCEED INTO KHOMO-EA-HLABA STREET, PROCEED PASS BEKKERSDAL WEST CLINIC UNTIL STOP SIGN, TURN RIGHT INTO R28. AT THE FOUR-WAY STOP, TURN LEFT INTO N12, PROCEED PASS ZUURBEKOM GARAGE, DROP OFF AND PICK UP, PROCEED TO LENZ N12 ROBOT, DROP OFF ALONG THE ROAD, PROCEED PASS THE SOWETO TURN-OFF, PROCEED ON N12, TURN LEFT INTO M2 EAST AND THEN TURN INTO RISSIK STREET. TURN RIGHT INTO BREE STREET AND THEN TURN LEFT INTO WANDERERS STREET, PROCEED AND ENTER WANDERES TAXI RANK. DROP OFF AND LOAD AND BACK THE SAME ROUTE.
- 7.1.1.1 BEKKERSDAL MAIN TAXI RANK KHOMO-EA-HLABA (Origin), MACHAENENG TAXI RANK (Destination) -GPWRDMGWTS0547(1000141001H800050395)FROM BEKKERSDAL TAXI RANK, LOAD, TURN LEFT INTO KHOMO-EA-HLABA STREET, PROCEED AND TURN LEFT INTO R28 TO VEREENIGING, PROCEED AND PASS THE JHB-POTCH FOUR-WAY STOP. PROCEED ON R28 AND TURN LEFT INTO GOLDEN HIGHWAY, AND TURN RIGHT INTO EVATON. COLLECT HAWKERS FROM THE FOLLOWING ADDRESS – 293 AVENDAL RD, 276 BATES ROAD, 293 WEST ROAD, 380 AVONDAL ROAD, 277 AVONDAL RD BACK THE SAME ROUTE
- 7.1.1.1 WESTONARIA MAIN TAXI RANK (DAVIES STREET) (Origin), LEEUDOORN MINE TAXI RANK (Destination) -GPWRDMGWTS0512(1000VO1001GY00050399)FROM WESTONARIA DAVIES STREET MAIN RANK, LOAD, TURN LEFT INTO PRESIDENT STEIN STREET, PROCEED AND TURN RIGHT INTO VAN BIEBEEK STREET, TURN RIGHT INTO JAN BLIGNAUT ROAD, PROCEED AND JOIN N12 LEADING TO POTCEFSTROOM, THEN TURN LEFT INTO A PRIVATE ROAD, DROP OFF AND LOAD, PROCEED PASS GLENHARVIE, THEN TURN RIGHT INTO A PRIVATE ROAD LEADING TO LEEUDORN MINE TAXI RANK, DROP OFF AND LOAD AND RETURN THE SAME ROUTE
- 7.1.1.2 WESTONARIA MAIN TAXI RANK (DAVIES STREET) (Origin), POORTJIE MAIN TAXI RANK (Destination) -GPWRDMGWTS0515(1000VO1001H000050400)FROM WESTONARIA DAVIES STREET RANK, LOAD, PROCEED INTO PRESIDENT STREET, PROCEED INTO NEPTUNUS STREET, THEN TURN RIGHT INTO R28, PROCEED PASS FOUR WAY STOP, ALONG R28 DROP OFF, PROCEED TO ENGEN GARAGE DROP OFF AND PICK UP, PROCEED TO JACHFONTEIN, DROP OFF AND PICK UP, PROCEED AND TURN LEFT INTO A ROAD LEADING TO POORTJIE MAIN RANK, DROP OFF AND LOAD AND RETURN THE SAME ROUTE
- 7.1.1.2 BEKKERSDAL MAIN TAXI RANK KHOMO-EA-HLABA (Origin), WESTERN AREAS MINE MAIN TAXI RANK (Destination) - GPWRDMGWTS0538(1000VO1001GV00050401)FROM BEKKERSDAL MAIN TAXI RANK, LOAD, TURN LEFT INTO KHOMO-EA-HLABA STREET, TURN LEFT INTO R28, PROCEED PAST SIMUNYE SETTLEMENT, TURN LEFT INTO N12, THEN TURN RIGHT INTO PRIVATE ROAD LEADING TO WESTERN AREAS MINE TAXI RANK, DROP OFF AND LOAD. AND RETURN THE SAME ROUTE
- 7.1.1.2 WESTONARIA MAIN TAXI RANK (DAVIES STREET) (Origin), ELISBURG MINE TAXI RANK (Destination) -GPWRDMGWTS0509(1000VO1001GW00050402)FROM WESTONARIA DAVIES STREET RANK, LOAD, PROCEED INTO PRESIDENT STREET, PROCEED INTO VAN RIEBEECK STREET, PROCEED INTO NEPTUNUS STREET, THEN TURN RIGHT INTO R28, PROCEED PASS FOUR WAY STOP, DROP OFF AND PICK UP ALONG R28, PROCEED INTO R28 ROAD LEADING TO VEREENIGING, THEN TURN RIGHT INTO A PRIVATE ROAD PASSING HILLSHAVEN, DROP OFF AND PICK UP, THEN PROCEED INTO D1520 ROAD, TURN LEFT INTO A PRIVATE ROAD LEADING TO ELISBURG MINE TAXI RANK. DROP OFF AND LOAD AND RETURN THE SAME ROUTE.
- 7.1.1.2 WESTONARIA MAIN TAXI RANK (DAVIES STREET) (Origin), LENASIA & BARA STATION MAIN TAXI RANK (TRADE ROUTE MALL) (Destination) GPWRDMGWTS0522(1000VO1001H300050403)FROM WESTONARIA DAVIES STREET RANK, LOAD, PROCEED INTO PRESIDENT STREET, PROCEED INTO VAN RIEBEECK STREET, PROCEED INTO NEPUTUNUS STREET, TURN RIGHT INTO R28, THEN LEFT INTO N12, PROCEED TO ZUURBEKOM GARAGE, DROP OFF AND LOAD, PROCEED INTO R558, LEADING TO LENASIA, PROCEED OVER THE RAILWAY CROSSING, PROCEED TO TRADE ROUTE MALL MAIN RANK, DROP OFF BACK, RETURN BACK TO N12 LEADING TO JOHANNESBURG, THEN TURN LEFT INTO OLD POTCHEFSTROOM ROAD, PROCEED TO PROTEA GARDEN MALL, DROP OFF, PROCEED TO MOROKA POLICE STATION, DROP OFF ALONG THE ROAD, PROCEED TO BARAGWANATH TAXI RANK, DROP OFF AND LOAD. AND RETURN THE SAME ROUTE
- 7.1.1.2 WESTONARIA MAIN TAXI RANK (DAVIES STREET) (Origin), KLOOF MINE TAXI RANK (Destination) -GPWRDMGWTS0510(1000VO1001GX00050404)FROM WESTONARIA DAVIES STREET TAXI RANK, LOAD, TURN LEFT INTO PRESIDENT STYN STREET, TURN RIGHT INTO VAN RIEBEECK STREET, TURN RIGHT INTO JAN 22

BLIGNAUT STREET, THEN TURN RIGHT INTO N12 LEADING TO POTCHEFSTROOM, THEN TURN LEFT INTO A PRIVATE ROAD, DROP OFF AND PICK UP, TURN LEFT INTO BURNSKLOOF DRIVE, DROP OFF NEXT TO TOTAL GARAGE, PROCEED AND TURN LEFT INTO WATERKLOOF STREET, PROCEED PASS FOURWAY STOP, TURN RIGHT INTO BLOMSKLOOF DRIVE, PROCEED AND DROP OFF AND PICK UP AT SPAR, PROCEED AND TURN RIGHT INTO DE VILLIERSKLOOF STREET, DROP OFF, PROCEED AND TURN LEFT INTO PROTEA AVENUE, DROP OFF, TURN BACK AT PINE STREET AND RETURN ALONG PROTEA AVENUE, TURN LEFT INTO GLENHARVIE ROAD, PROCEED PASS KLOOF MINE MAIN OFFICES, PROCEED AND TURN LEFT NEXT TO THE KLOOF OLD POST OFFICES, PROCEED AND TURN RIGHT INTO THE MINE MAIN GATE, PROCEED INTO THE MINE TAXI RANK, DROP OFF AND LOAD.RETURN THE SAME ROUTE

- 7.1.1.2 WESTONARIA MAIN TAXI RANK (EDWARD STREET) (Origin), COOKE 3 MINE TAXI RANK (Destination) -GPWRDMGWTS0527(1001GU1001HB10050405)FROM WESTONARIA EDWARD STREET MAIN TAXI RANK, LOAD, TURN RIGHT FORBES STREET, PROCEED AND TURN LEFT INTO VAN REEBIEK STREET, TURN LEFT INTO NEPTUNUS STREET, TURN RIGHT INTO R28, TURN LEFT INTO N12, PROCEED PASS SIMUNYE EXT 4, TURN LEFT INTO COOK SECTION PRIVATE RD, PROCEED ACROSS RAILWAY LINE, PROCEED AND ENTER COOK 3 MINE TAXI RANK, DROP OFF AND LOAD. RETURN THE SAME ROUTE
- 7.1.1.2 WESTONARIA MAIN TAXI RANK (DAVIES STREET) (Origin), VENTERSPOST AND TOWNSHIP PICK UP POINT NEXT TO POST OFFICE (Destination) - GPWRDMGWTS0520(1001GU1001H100050406)FROM WESTONARIA FORBES RANK, LOAD, TURN LEFT INTO FORBES STREET, THEN LEFT INTO CONDRINGTON STREET, THEN RIGHT OVER THE RAILWAY CROSSING, PROCEED AND TURN LEFT INTO VANDERBIJL STREET, PROCEED STRAIGHT TO VENTERPOST MINE, DROP OFF AND LOAD, THEN PROCEED TO VENTERPOST TOWNSHIP, DROP OFF AND LOAD. AND RETURN THE SAME ROUTE.
- 7.1.1.2 WESTONARIA MAIN TAXI RANK (DAVIES STREET) (Origin), RANDFONTEIN STATION MAIN TAXI RANK (Destination) - GPWRDMGWTS0526(1001GT1001G110050407)FROM FORBES STREET TAXI RANK, LOAD, PROCEED INTO FORBES STREET, PROCEED INTO BOTHA STREET, PROCEED UP TO EDWARDS STREET, TURN RIGHT INTO R28, PROCEED TO PEZVALLEY ROAD, DROP OFF, PROCEED TO SEGAETSHO ROAD DROP OFF, PROCEED TO NGQONYELA STREET, DROP OFF, PROCEED TO FOUR-WAY STOP, DROP OFF, PROCEED TO MAIN REEF ROAD IN RANDFONTEIN, TURN LEFT INTO TWEEDE STREET, TURN RIGHT INTO VILLAGE STREET, DROP OFF, PROCEED TO SUTHERLAND STREET, TURN LEFT INTO RANDFONTEIN STATION TAXI RANK, DROP OFF AND LOAD AND RETURN THE SAME ROUTE.
- 7.1.1.2 BEKKERSDAL MAIN TAXI RANK KHOMO-EA-HLABA (Origin), LEEUDOORN MINE TAXI RANK (Destination) -GPWRDMGWTS0511(1001H51001GY00051613)FROM BEKKERSDAL MAIN TAXI RANK, LOAD, TURN RIGHT INTO KHOMO-EA-HLABA STREET, PROCEED TO R28 ROAD, TURN LEFT INTO R28, THEN TURN RIGHT INTO N12, LEADING TO POTCHEFSTROOM, THEN TURN LEFT INTO A PRIVATE ROAD, DROP OFF AND LOAD, PROCEED PASS GLENHARVIE, THEN TURN RIGHT INTO A PRIVATE ROAD LEADING TO LEEUDORN MINE TAXI RANK DROP OFF AND LOAD AND RETURN THE SAME ROUTE.
- 7.1.1.2 WESTONARIA MAIN TAXI RANK (DAVIES STREET) (Origin), LIBANON MINE TAXI RANK (Destination) -GPWRDMGWTS0514(1000VO1001GZ00051614)FROM WESTONARIA DAVIES STREET TAXI RANK, LOAD, TURN LEFT INTO PRESIDENT STYN STREET, TURN RIGHT INTO BOTHA STREET WHICH JOINS BRIDGES STREET, THEN PROCEED STRAIGHT TO LIBANON MINE TAXI RANK. DROP OFF AND LOAD. AND RETURN THE SAME ROUTE
- 7.1.1.3 WESTONARIA MAIN TAXI RANK (DAVIES STREET) (Origin), CARLETONVILLE MAIN TAXI RANK (Destination) -GPWRDMGWTS0528(1000VO10000M10051617)FROM DAVIES STREET TAXI RANK, LOAD, PROCEED INTO ALLEN STREET, TURN RIGHT INTO BOTHA STREET, TURN LEFT INTO LIBANON GOLD MINE PRIVATE ROAD, THEN TURN RIGHT INTO N12 (JOHANNESBURG-POTCHEFSTROOM ROAD), THEN TURN RIGHT INTO R501, PROCEED PASS COROBRICK, DROP OFF, PROCEED TO EAST-DRIEFONTEIN ROAD, DROP OFF, PROCEED TO WEST-DRIEFONTEIN ROAD, DROP OFF, PROCEED TO FOUR WAY STOP, TURN INTO AGNEW STREET, PROCEED OVER RAILWAY LINE INTO AGATE STREET,PROCEED PASS ANNAN ROAD, THEN TURN INTO ONYX AVENUE, THEN TURN LEFT INTO CARLETONVILLE TAXI RANK, DROP OFF AND LOAD. AND BACK SAME ROUTE.
- 7.1.1.3 BEKKERSDAL MAIN TAXI RANK KHOMO-EA-HLABA (Origin), POORTJIE MAIN TAXI RANK (Destination) -GWRDMGWTS0539(1001H51001H000050377)FROM BEKKERSDAL KHOMO-EA-HLABA TAXI RANK, LOAD, TURN LEFT INTO KHOMO-EA-HLABA STREET, PROCEED AND TURN LEFT INTO R28, PROCEED PASS FOURWAY STOP (JHB-POTCH), PROCEED ON R28 AND ENTER POORTJIE MAIN TAXI RANK, DROP OFF AND LOAD AND BACK USING SAME ROUTE TO BEKKERSDAL VIA WESTONARIA
- 7.1.1.3 BEKKERSDAL MAIN TAXI RANK KHOMO-EA-HLABA (Origin), KLOOF MINE TAXI RANK (Destination) -

GPWRDMGWTS0519(1001H51001GX00050378)FROM BEKKERSDAL MAIN RANK INTO KHOMO-EA-HLABA STREET, LOAD, TURN LEFT INTO R28, PROCEED PAST SIMUNYE SETTLEMENT INTO FOURWAY STOP, THEN TURN RIGHT INTO N12, PROCEED TILL PROTEA, DROP OFF AND LOAD ALONG THE ROAD, PROCEED TILL LIBANON PRIVATE ROAD, DROP OFF AND PICK UP ALONG THE ROAD, PROCEED AND TURN LEFT INTO GLENHARVIE PRIVATE ROAD, PROCEED AND TURN LEFT INTO BARNSKLOOF DRIVE, DROP OFF AND PICK UP NEXT TO TOTAL GARAGE, PROCEED AND DROP OFF ALONG THE ROAD TILL STOP SIGN, THEN TURN LEFT INTO WATERSKLOOF STREET, PROCEED PASSING FOUR-WAY STOP, TURN RIGHT INTO BLOMSKLOOF STREET, DROP OFF AND PICK UP AT SPAR, PROCEED AND TURN RIGHT INTO DEVILLIERS KLOOF STREET, DROP OFF AND PICK UP TILL T-JUNCTION, TURN LEFT INTO PROTEA STREET, PROCEED AND DROP OFF/PICK UP TILL PINE STREET AND RETURN THE SAME ROUTE, TURN LEFT INTO GLENHARVIE/KLOOF PRIVATE ROAD, PROCEED PASS KLOOF MINE OFFICES, DROP OFF AND PICK UP ALONG THE ROAD, PROCEED TO THREE WAY STOP AND TURN LEFT INTO KLOOF MINE TAXI RANK, DROP OFF AND LOAD AND BACK THE SAME ROUTE.

- 7.1.1.3 BEKKERSDAL MAIN TAXI RANK KHOMO-EA-HLABA (Origin), LIBANON MINE TAXI RANK (Destination) -GPWRDMGWTS0513(1001H51001GZ00050376)FROM BEKEKRSDAL MAIN RANK, LOAD, TURN LEFT INTO KHOMO-EA-HLABA STREET, PROCEED TO R28 ROAD,TURN LEFT INTO R28, TURN RIGHT INTO VANDERBIJL STREET, TURN LEFT AND PROCEED OVER THE RAIL-WAY CROSSING,THEN TURN RIGHT AND LEFT THEN PROCEED STRAIGHT AND TURN RIGHT INTO BRIDGES STREET, PROCEED STRAIGHT TO LIBANON MINE TAXI RANK, DROP OFF AND LOAD RETURN USING SAME ROUTE BACK TO BEKKERSDAL
- 7.1.1.3 BEKKERSDAL MAIN TAXI RANK KHOMO-EA-HLABA (Origin), ELISBURG MINE TAXI RANK (Destination) -GPWRDMGWTS0518(1000141001GW00050379)FROM BEKKERSDAL MAIN RANK INTO KHOMO-EA-HLABA STREET, LOAD; PROCEED TO R28 ROAD, TURN LEFT INTO R28, THEN PROCEED STRAIGHT AND CROSS THE FOUR WAY STOP, DROP OFF AND PICK UP, THEN TURN RIGHT INTO A ROAD WHICH PASSES HILLSHAVEN, THEN TURN LEFT INTO A ROAD LEADING TOWARD THE MINE AND TURN LEFT INTO A PRIVATE MINE ROAD LEADING TO ELISBURG MINE RANK AND RETURN THE SAME ROUTE

3) AA74 MANDELA SECTION, BEKKERSDAL, WESTONARIA, 1779 GREATER WESTONARIA
TRANSPORT SERVICES
5) 1 x 14 (Seating)
Gazette Number: WR30 (18 Apr 2012)

- 7.1.) Proposed List of Routes
- 7.1.1.) Minibus taxi-type service
- 7.1.1.1. BEKKERSDAL MAIN TAXI RANK KHOMO-EA-HLABA (Origin), ELISBURG MINE TAXI RANK (Destination) -GPWRDMGWTS0518(1000141001GW00050379)FROM BEKKERSDAL MAIN RANK INTO KHOMO-EA-HLABA STREET, LOAD; PROCEED TO R28 ROAD, TURN LEFT INTO R28, THEN PROCEED STRAIGHT AND CROSS THE FOUR WAY STOP, DROP OFF AND PICK UP, THEN TURN RIGHT INTO A ROAD WHICH PASSES HILLSHAVEN, THEN TURN LEFT INTO A ROAD LEADING TOWARD THE MINE AND TURN LEFT INTO A PRIVATE MINE ROAD LEADING TO ELISBURG MINE RANK AND RETURN THE SAME ROUTE
- 7.1.1.2. BEKKERSDAL MAIN TAXI RANK KHOMO-EA-HLABA (Origin), POORTJIE MAIN TAXI RANK (Destination) -GWRDMGWTS0539(1001H51001H000050377)FROM BEKKERSDAL KHOMO-EA-HLABA TAXI RANK, LOAD, TURN LEFT INTO KHOMO-EA-HLABA STREET, PROCEED AND TURN LEFT INTO R28, PROCEED PASS FOURWAY STOP (JHB-POTCH), PROCEED ON R28 AND ENTER POORTJIE MAIN TAXI RANK, DROP OFF AND LOAD AND BACK USING SAME ROUTE TO BEKKERSDAL VIA WESTONARIA
- 7.1.1.3. BEKKERSDAL MAIN TAXI RANK KHOMO-EA-HLABA (Origin), KLOOF MINE TAXI RANK (Destination) -GPWRDMGWTS0519(1001H51001GX00050378)FROM BEKKERSDAL MAIN RANK INTO KHOMO-EA-HLABA STREET, LOAD, TURN LEFT INTO R28, PROCEED PAST SIMUNYE SETTLEMENT INTO FOURWAY STOP, THEN TURN RIGHT INTO N12, PROCEED TILL PROTEA, DROP OFF AND LOAD ALONG THE ROAD, PROCEED TILL LIBANON PRIVATE ROAD, DROP OFF AND PICK UP ALONG THE ROAD, PROCEED AND TURN LEFT INTO GLENHARVIE PRIVATE ROAD, PROCEED AND TURN LEFT INTO BARNSKLOOF DRIVE, DROP OFF AND PICK UP NEXT TO TOTAL GARAGE, PROCEED AND DROP OFF ALONG THE ROAD TILL STOP SIGN, THEN TURN LEFT INTO WATERSKLOOF STREET, PROCEED PASSING FOUR-WAY STOP, TURN RIGHT INTO BLOMSKLOOF STREET, DROP OFF AND PICK UP AT SPAR, PROCEED AND TURN RIGHT INTO DEVILLIERS KLOOF STREET, DROP OFF AND PICK UP TILL T-JUNCTION, TURN LEFT INTO PROTEA STREET, PROCEED AND DROP OFF/PICK

UP TILL PINE STREET AND RETURN THE SAME ROUTE, TURN LEFT INTO GLENHARVIE/KLOOF PRIVATE ROAD, PROCEED PASS KLOOF MINE OFFICES, DROP OFF AND PICK UP ALONG THE ROAD, PROCEED TO THREE WAY STOP AND TURN LEFT INTO KLOOF MINE TAXI RANK, DROP OFF AND LOAD AND BACK THE SAME ROUTE.

- 7.1.1.4. WESTONARIA MAIN TAXI RANK (DAVIES STREET) (Origin), CARLETONVILLE MAIN TAXI RANK (Destination) -GPWRDMGWTS0528(1000VO10000M10051617)FROM DAVIES STREET TAXI RANK, LOAD, PROCEED INTO ALLEN STREET, TURN RIGHT INTO BOTHA STREET, TURN LEFT INTO LIBANON GOLD MINE PRIVATE ROAD, THEN TURN RIGHT INTO N12 (JOHANNESBURG-POTCHEFSTROOM ROAD), THEN TURN RIGHT INTO R501, PROCEED PASS COROBRICK, DROP OFF, PROCEED TO EAST-DRIEFONTEIN ROAD, DROP OFF, PROCEED TO WEST-DRIEFONTEIN ROAD, DROP OFF, PROCEED TO FOUR WAY STOP, TURN INTO AGNEW STREET, PROCEED OVER RAILWAY LINE INTO AGATE STREET,PROCEED PASS ANNAN ROAD, THEN TURN INTO ONYX AVENUE, THEN TURN LEFT INTO CARLETONVILLE TAXI RANK, DROP OFF AND LOAD. AND BACK SAME ROUTE.
- 7.1.1.5. BEKKERSDAL MAIN TAXI RANK KHOMO-EA-HLABA (Origin), LIBANON MINE TAXI RANK (Destination) -GPWRDMGWTS0513(1001H51001GZ00050376)FROM BEKEKRSDAL MAIN RANK, LOAD, TURN LEFT INTO KHOMO-EA-HLABA STREET, PROCEED TO R28 ROAD,TURN LEFT INTO R28, TURN RIGHT INTO VANDERBIJL STREET, TURN LEFT AND PROCEED OVER THE RAIL-WAY CROSSING,THEN TURN RIGHT AND LEFT THEN PROCEED STRAIGHT AND TURN RIGHT INTO BRIDGES STREET, PROCEED STRAIGHT TO LIBANON MINE TAXI RANK, DROP OFF AND LOAD RETURN USING SAME ROUTE BACK TO BEKKERSDAL
- 7.1.1.6. WESTONARIA MAIN TAXI RANK (DAVIES STREET) (Origin), LIBANON MINE TAXI RANK (Destination) -GPWRDMGWTS0514(1000VO1001GZ00051614)FROM WESTONARIA DAVIES STREET TAXI RANK, LOAD, TURN LEFT INTO PRESIDENT STYN STREET, TURN RIGHT INTO BOTHA STREET WHICH JOINS BRIDGES STREET, THEN PROCEED STRAIGHT TO LIBANON MINE TAXI RANK. DROP OFF AND LOAD. AND RETURN THE SAME ROUTE
- 7.1.1.7. BEKKERSDAL MAIN TAXI RANK KHOMO-EA-HLABA (Origin), LEEUDOORN MINE TAXI RANK (Destination) -GPWRDMGWTS0511(1001H51001GY00051613)FROM BEKKERSDAL MAIN TAXI RANK, LOAD, TURN RIGHT INTO KHOMO-EA-HLABA STREET, PROCEED TO R28 ROAD, TURN LEFT INTO R28, THEN TURN RIGHT INTO N12, LEADING TO POTCHEFSTROOM, THEN TURN LEFT INTO A PRIVATE ROAD, DROP OFF AND LOAD, PROCEED PASS GLENHARVIE, THEN TURN RIGHT INTO A PRIVATE ROAD LEADING TO LEEUDORN MINE TAXI RANK DROP OFF AND LOAD AND RETURN THE SAME ROUTE.
- 7.1.1.8. WESTONARIA MAIN TAXI RANK (DAVIES STREET) (Origin), RANDFONTEIN STATION MAIN TAXI RANK (Destination) - GPWRDMGWTS0526(1001GT1001G110050407)FROM FORBES STREET TAXI RANK, LOAD, PROCEED INTO FORBES STREET, PROCEED INTO BOTHA STREET, PROCEED UP TO EDWARDS STREET, TURN RIGHT INTO R28, PROCEED TO PEZVALLEY ROAD, DROP OFF, PROCEED TO SEGAETSHO ROAD DROP OFF, PROCEED TO NGQONYELA STREET, DROP OFF, PROCEED TO FOUR-WAY STOP, DROP OFF, PROCEED TO MAIN REEF ROAD IN RANDFONTEIN, TURN LEFT INTO TWEEDE STREET, TURN RIGHT INTO VILLAGE STREET, DROP OFF, PROCEED TO SUTHERLAND STREET, TURN LEFT INTO RANDFONTEIN STATION TAXI RANK, DROP OFF AND LOAD AND RETURN THE SAME ROUTE.
- 7.1.1.9. WESTONARIA MAIN TAXI RANK (DAVIES STREET) (Origin), VENTERSPOST AND TOWNSHIP PICK UP POINT NEXT TO POST OFFICE (Destination) - GPWRDMGWTS0520(1001GU1001H100050406)FROM WESTONARIA FORBES RANK, LOAD, TURN LEFT INTO FORBES STREET, THEN LEFT INTO CONDRINGTON STREET, THEN RIGHT OVER THE RAILWAY CROSSING, PROCEED AND TURN LEFT INTO VANDERBIJL STREET, PROCEED STRAIGHT TO VENTERPOST MINE, DROP OFF AND LOAD, THEN PROCEED TO VENTERPOST TOWNSHIP, DROP OFF AND LOAD. AND RETURN THE SAME ROUTE.
- 7.1.1.1 WESTONARIA MAIN TAXI RANK (EDWARD STREET) (Origin), COOKE 3 MINE TAXI RANK (Destination) -GPWRDMGWTS0527(1001GU1001HB10050405)FROM WESTONARIA EDWARD STREET MAIN TAXI RANK, LOAD, TURN RIGHT FORBES STREET, PROCEED AND TURN LEFT INTO VAN REEBIEK STREET, TURN LEFT INTO NEPTUNUS STREET, TURN RIGHT INTO R28, TURN LEFT INTO N12, PROCEED PASS SIMUNYE EXT 4, TURN LEFT INTO COOK SECTION PRIVATE RD, PROCEED ACROSS RAILWAY LINE, PROCEED AND ENTER COOK 3 MINE TAXI RANK, DROP OFF AND LOAD. RETURN THE SAME ROUTE
- 7.1.1.1 WESTONARIA MAIN TAXI RANK (DAVIES STREET) (Origin), KLOOF MINE TAXI RANK (Destination) -GPWRDMGWTS0510(1000VO1001GX00050404)FROM WESTONARIA DAVIES STREET TAXI RANK, LOAD, TURN LEFT INTO PRESIDENT STYN STREET, TURN RIGHT INTO VAN RIEBEECK STREET, TURN RIGHT INTO JAN BLIGNAUT STREET, THEN TURN RIGHT INTO N12 LEADING TO POTCHEFSTROOM, THEN TURN LEFT INTO A 25

PRIVATE ROAD, DROP OFF AND PICK UP, TURN LEFT INTO BURNSKLOOF DRIVE, DROP OFF NEXT TO TOTAL GARAGE, PROCEED AND TURN LEFT INTO WATERKLOOF STREET, PROCEED PASS FOURWAY STOP, TURN RIGHT INTO BLOMSKLOOF DRIVE, PROCEED AND DROP OFF AND PICK UP AT SPAR, PROCEED AND TURN RIGHT INTO DE VILLIERSKLOOF STREET, DROP OFF, PROCEED AND TURN LEFT INTO PROTEA AVENUE, DROP OFF, TURN BACK AT PINE STREET AND RETURN ALONG PROTEA AVENUE, TURN LEFT INTO GLENHARVIE ROAD, PROCEED PASS KLOOF MINE MAIN OFFICES, PROCEED AND TURN LEFT NEXT TO THE KLOOF OLD POST OFFICES, PROCEED AND TURN RIGHT INTO THE MINE MAIN GATE, PROCEED INTO THE MINE TAXI RANK, DROP OFF AND LOAD.RETURN THE SAME ROUTE

- 7.1.1.1 WESTONARIA MAIN TAXI RANK (DAVIES STREET) (Origin), ELISBURG MINE TAXI RANK (Destination) -GPWRDMGWTS0509(1000VO1001GW00050402)FROM WESTONARIA DAVIES STREET RANK, LOAD, PROCEED INTO PRESIDENT STREET, PROCEED INTO VAN RIEBEECK STREET, PROCEED INTO NEPTUNUS STREET, THEN TURN RIGHT INTO R28, PROCEED PASS FOUR WAY STOP, DROP OFF AND PICK UP ALONG R28, PROCEED INTO R28 ROAD LEADING TO VEREENIGING, THEN TURN RIGHT INTO A PRIVATE ROAD PASSING HILLSHAVEN, DROP OFF AND PICK UP, THEN PROCEED INTO D1520 ROAD, TURN LEFT INTO A PRIVATE ROAD LEADING TO ELISBURG MINE TAXI RANK. DROP OFF AND LOAD AND RETURN THE SAME ROUTE.
- 7.1.1.1 WESTONARIA MAIN TAXI RANK (DAVIES STREET) (Origin), LENASIA & BARA STATION MAIN TAXI RANK (TRADE ROUTE MALL) (Destination) GPWRDMGWTS0522(1000VO1001H300050403)FROM WESTONARIA DAVIES STREET RANK, LOAD, PROCEED INTO PRESIDENT STREET, PROCEED INTO VAN RIEBEECK STREET, PROCEED INTO NEPUTUNUS STREET, TURN RIGHT INTO R28, THEN LEFT INTO N12, PROCEED TO ZUURBEKOM GARAGE, DROP OFF AND LOAD, PROCEED INTO R558, LEADING TO LENASIA, PROCEED OVER THE RAILWAY CROSSING, PROCEED TO TRADE ROUTE MALL MAIN RANK, DROP OFF BACK, RETURN BACK TO N12 LEADING TO JOHANNESBURG, THEN TURN LEFT INTO OLD POTCHEFSTROOM ROAD, PROCEED TO PROTEA GARDEN MALL, DROP OFF, PROCEED TO MOROKA POLICE STATION, DROP OFF ALONG THE ROAD, PROCEED TO PIMVILLE, DROP OFF ALONG THE ROAD, PROCEED TO BARAGWANATH TAXI RANK, DROP OFF AND LOAD.

AND RETURN THE SAME ROUTE

- 7.1.1.1 WESTONARIA MAIN TAXI RANK (DAVIES STREET) (Origin), LEEUDOORN MINE TAXI RANK (Destination) -GPWRDMGWTS0512(1000VO1001GY00050399)FROM WESTONARIA DAVIES STREET MAIN RANK, LOAD, TURN LEFT INTO PRESIDENT STEIN STREET, PROCEED AND TURN RIGHT INTO VAN BIEBEEK STREET, TURN RIGHT INTO JAN BLIGNAUT ROAD, PROCEED AND JOIN N12 LEADING TO POTCEFSTROOM, THEN TURN LEFT INTO A PRIVATE ROAD, DROP OFF AND LOAD, PROCEED PASS GLENHARVIE, THEN TURN RIGHT INTO A PRIVATE ROAD LEADING TO LEEUDORN MINE TAXI RANK, DROP OFF AND LOAD AND RETURN THE SAME ROUTE
- 7.1.1.1 BEKKERSDAL MAIN TAXI RANK KHOMO-EA-HLABA (Origin), WESTERN AREAS MINE MAIN TAXI RANK (Destination) - GPWRDMGWTS0538(1000VO1001GV00050401)FROM BEKKERSDAL MAIN TAXI RANK, LOAD, TURN LEFT INTO KHOMO-EA-HLABA STREET, TURN LEFT INTO R28, PROCEED PAST SIMUNYE SETTLEMENT, TURN LEFT INTO N12, THEN TURN RIGHT INTO PRIVATE ROAD LEADING TO WESTERN AREAS MINE TAXI RANK, DROP OFF AND LOAD. AND RETURN THE SAME ROUTE
- 7.1.1.1 WESTONARIA MAIN TAXI RANK (DAVIES STREET) (Origin), POORTJIE MAIN TAXI RANK (Destination) -GPWRDMGWTS0515(1000VO1001H000050400)FROM WESTONARIA DAVIES STREET RANK, LOAD, PROCEED INTO PRESIDENT STREET, PROCEED INTO NEPTUNUS STREET, THEN TURN RIGHT INTO R28, PROCEED PASS FOUR WAY STOP, ALONG R28 DROP OFF, PROCEED TO ENGEN GARAGE DROP OFF AND PICK UP, PROCEED TO JACHFONTEIN, DROP OFF AND PICK UP, PROCEED AND TURN LEFT INTO A ROAD LEADING TO POORTJIE MAIN RANK, DROP OFF AND LOAD AND RETURN THE SAME ROUTE
- 7.1.1.1 BEKKERSDAL MAIN TAXI RANK KHOMO-EA-HLABA (Origin), MACHAENENG TAXI RANK (Destination) -GPWRDMGWTS0547(1000141001H800050395)FROM BEKKERSDAL TAXI RANK, LOAD, TURN LEFT INTO KHOMO-EA-HLABA STREET, PROCEED AND TURN LEFT INTO R28 TO VEREENIGING, PROCEED AND PASS THE JHB-POTCH FOUR-WAY STOP. PROCEED ON R28 AND TURN LEFT INTO GOLDEN HIGHWAY, AND TURN RIGHT INTO EVATON. COLLECT HAWKERS FROM THE FOLLOWING ADDRESS – 293 AVENDAL RD, 276 BATES ROAD, 293 WEST ROAD, 380 AVONDAL ROAD, 277 AVONDAL RD BACK THE SAME ROUTE
- 7.1.1.1 BEKKERSDAL MAIN TAXI RANK KHOMO-EA-HLABA (Origin), RANDFONTEIN STATION MAIN TAXI RANK (Destination) - GPWRDMGWTS0525(1000141001G110050398)FROM KHOMO-EA-HLABA STREET, LOAD, TURN RIGHT INTO R28 TO RANDFONTEIN, PROCEED TO PELZVALLEY ROAD, DROP OFF AND PICK UP ALONG THE ROAD, PROCEED TO SEGAETSHO ROAD, DROP OFF AND PICK UP, PROCEED TO NGQONYELA STREET, DROP OFF AND PICK UP, PROCEED TO FOUR WAY STOP, DROP OFF, PROCEED TO RANDFONTEIN MAIN REEF ROAD, TURN LEFT INTO TWEEDE STREET, AND TURN RIGHT INTO VILLAGE STREET, DROP OFF, PROCEED 26

TO SUTHERLAND STREET, TURN LEFT AND ENTER RANDFONTEIN STATION MAIN TAXI RANK, DROP OFF AND LOAD AND RETURN SAME ROUTE.

- 7.1.1.1 WESTONARIA MAIN TAXI RANK (FORGES STREET) (Origin), RANDFONTEIN STATION MAIN TAXI RANK (Destination) - GPWRDMGWTS0501(1001GT1001G110050397)FROM WESTONARIA FORBES STREET MAIN TAXI RANK, LOAD, PROCEED INTO FORBES STREET, PROCEED INTO BOTHA STREET, PROCEED TO EDWARD STREET, PROCEED INTO R28, DROP-OFF AND LOAD NEXT TO SEGAETSHO ROAD, PROCEED TO NGQONYELA STREET, DROP -OFF AND PICK UP, PROCEED TO FOUR WAYS STOP, DROP OFF, PROCEED TO RANDFONTEIN MAIN REEF ROAD AND THEN TURN LEFT INTO TWEEDE STREET, TURN RIGHT INTO VILLAGE STREET, DROP OFF, PROCEED TO SUTHERLAND STREET, TURN RIGHT INTO RANDFONTEIN STATION MAIN TAXI RANK, DROP OFF AND LOAD. RETURN THE SAME ROUTE
- 7.1.1.2 BEKKERSDAL MAIN TAXI RANK KHOMO-EA-HLABA (Origin), CARLETONVILLE MAIN TAXI RANK (Destination) -GPWRDMGWTS0529(10001410000M10050393)FROM BEKKERSDAL TAXI RANK ON KHOMO-EA-HLABA STREET, LOAD, TURN LEFT INTO R28, PROCEED PAST SIMUNYE SETTLEMENT UNTIL FOURWAY STOP (JOHANNESBURG-POTCHEFSTROOM). TURN RIGHT INTO N12 WEST, PROCEED AND TURN RIGHT INTO R501, PROCEED TO COROBRICK, DROP OFF, PROCEED TO EAST-DRIEFONTEIN ROAD, DROP OFF, PROCEED TO WEST-DRIEFONTEIN ROAD, DROP OFF, PROCEED TO FOURWAY STOP, TURN RIGHT INTO AGNEW ROAD, PROCEED OVER RAILWAY LINE INTO AGATE STREET, PROCEED PASS ANNAN ROAD, THEN TURN INTO ONXY AVENUE, AND THEN TURN LEFT INTO CARLETONVILLE TAXI RANK, DROP OFF AND LOAD AND BACK THE SAME ROUTE
- 7.1.1.2 BEKKERSDAL MAIN TAXI RANK KHOMO-EA-HLABA (Origin), JOHANNESBURG WANDERES MAIN RANK (Destination) - GPWRDMGWTS0524(1000141001H600050394)FROM BEKKERSDAL TAXI RANK, LOAD, PROCEED INTO KHOMO-EA-HLABA STREET, PROCEED PASS BEKKERSDAL WEST CLINIC UNTIL STOP SIGN, TURN RIGHT INTO R28. AT THE FOUR-WAY STOP, TURN LEFT INTO N12, PROCEED PASS ZUURBEKOM GARAGE, DROP OFF AND PICK UP, PROCEED TO LENZ N12 ROBOT, DROP OFF ALONG THE ROAD, PROCEED PASS THE SOWETO TURN-OFF, PROCEED ON N12, TURN LEFT INTO M2 EAST AND THEN TURN INTO RISSIK STREET. TURN RIGHT INTO BREE STREET AND THEN TURN LEFT INTO WANDERERS STREET, PROCEED AND ENTER WANDERES TAXI RANK. DROP OFF AND LOAD AND BACK THE SAME ROUTE.
- 7.1.1.2 BEKKERSDAL MAIN TAXI RANK KHOMO-EA-HLABA (Origin), WESTONARIA MAIN TAXI RANK (EDWARD STREET) (Destination) - GPWRDMGWTS0505(1000141001GU00050392)FROM BEKKERSDAL MAIN TAXI RANK, LOAD, TURN RIGHT INTO KHOMO-EA-HLABA STREET, PROCEED AND TURN LEFT INTO R28, PROCEED AND TURN RIGHT INTO VAN DER BEIJL STREET. DROP OFF AND PICK UP, PROCEED TO GRINAKER, DROP OFF AND PICK UP, THEN TURN LEFT TO RAILWAY CROSSING, THEN TURN RIGHT INTO INDUSTRIAL AREA INTO DARFCALL STREET, PROCEED AND TURN LEFT INTO EDWARD AVENUE, PROCEED AND TURN RIGHT INTO THE WESTONARIA EDWARD STREET TAXI RANK. DROP OFF AND LOAD.

RETURN THE SAM EROUTE

ALTERNATIVELY: FROM R28, DROP OFF AT REAKAGA ROAD, PROCEED AND TURN BACK INTO EDWARD STREET, PROCEED ON EDWARD AND DROP OFF ALONG THE ROAD, PROCEED UNTIL YOU EBTER THE WESTONARION EDWARD STREET TAXI RANK

- 7.1.1.2 BEKKERSDAL MAIN TAXI RANK KHOMO-EA-HLABA (Origin), WESTERN AREAS MINE MAIN TAXI RANK (Destination) - GPWRDMGWTS0517(1000141001GV00050391)FROM BEKKERSDAL MAIN RANK KHOMO-EA-HLABA STREET, LOAD,TURN LEFT INTO R28 PROCEED, PROCEED PAST SIMUNYE SETTLEMENT, PROCEED TO FOUR WAY STOP, DROP OFF AND LOAD THEN TURN LEFT INTO N12, THEN TURN RIGHT INTO A PRIVATE ROAD LEADING STRAIGHT TO WESTERN AREAS MINE TAXI RANK, DROP OFF AND LOAD AND RETURN THE SAME ROUTE
- 7.1.1.2 BEKKERSDAL MAIN TAXI RANK KHOMO-EA-HLABA (Origin), COOKE 1, 2,3 & DOORNKOP MINE TAXI RANK (Destination) - GPWRDMGWTS0530(1000141001HA10050389)FROM BEKKERSDAL MAIN RANK, LOAD, TURN LEFT INTO KHOMO-EA-HLABA STREET, TURN LEFT INTO PANYA-PANYA STREET, THEN PROCEED TOWARDS THE NORTH-WEST, EXIT INTO THE ROAD BETWEEN R28 & R559, THEN TURN RIGHT INTO COOKE 2 MINE RANK, DROP OFF AND LOAD, PROCEED TO COOKE 3 MINE RANK, DROP OFF AND LOAD,PROCEED TO COOKE 1 MINE RANK, DROP OFF AND LOAD,RETURN BACK TO R559, PROCEED AND TURN LEFT INTO R558, PROCEED AND RETURN THE SAME ROUTE TO BEKKERSDAL
- 7.1.1.2 BEKKERSDAL MAIN TAXI RANK KHOMO-EA-HLABA (Origin), LENASIA & BARA MAIN TAXI RANK (STATRADE 27

ROUTE MALL) (Destination) - GPWRDMGWTS0521(1000141001H200050390)FROM BEKKERSDAL MAIN RANK, RIGHT INTO KHOMO-EA-HLABA STREET, LOAD, THEN TURN LEFT INTO R28, THEN TURN LEFT INTO N12 LEADING TO JOHANNESBURG, THEN TURN RIGHT INTO R558 LEADING TO LENASIA, THEN TURN LEFT AND PROCEED OVER THE RAILWAY CROSSING, PROCEED TO MAIN RANK TRADE ROUTE MALL, DROP OFF, THEN BACK TO N12 LEADING TO JOHANNESBURG, THEN TURN LEFT INTO OLD POTCHEFSTROOM ROAD, STRAIGHT, PASS PROTEA GARDENS MALL, DROP OFF, PROCEED TO MOROKA POLICE STATION, DROP OFF ALONG THE ROAD, PROCEED TO PIMVILLE, DROP OFF, PROCEED TO BARAGWANATH TAXI RANK, DROP OFF AND LOAD AND RETURN THE SAME ROUTE.

- 7.1.1.2 BEKKERSDAL MAIN TAXI RANK KHOMO-EA-HLABA (Origin), VENTERSPOST AND TOWNSHIP PICK UP POINT NEXT TO POST OFFICE (Destination) - GPWRDMGWTS0532(1000141001H100050387)FROM BEKKERSDAL MAIN RANK, LOAD, TURN LEFT INTO KHOMO-EA-HLABA STREET, PROCEED STRAIGHT AND PASS THE R28, TURN RIGHT INTO A ROAD LEADING TO VENTERSPOST, PROCEED AND DROP OFF AT STOP SIGN, TURN RIGHT INTO VENTERSPOST PRIVATE ROAD, PROCEED AND ENTER VENTERSPOST TOWNSHIP TEMPORARY TAXI RANK NEXT TO POST OFFICE, DROP OFF AND LOAD. RETURN BACK THE SAME ROUTE
- 7.1.1.2 BEKKERSDAL MAIN TAXI RANK KHOMO-EA-HLABA (Origin), LERATON HOSPITAL TAXI RANK (Destination) -GPWRDMGWTS0531(1000141001H910050388)FROM BEKKERSDAL MAIN RANK, LOAD, TURN LEFT INTO KHOMO-EA-HLABA STREET, TURN LEFT INTO PANYA-PANYA STREET, PROCEED TO THE NORTH WEST EXIT, TURN RIGHT INTO THE ROAD BETWEEN R28 & R558, THEN STRAIGHT AND TURN LEFT INTO R559. THEN STRAIGHT AND PASS A FOURWAY STOP, AND LEFT INTO LERATONG HOSPITAL MAIN TAXI RANK, DROP OFF AND LOAD. AND RETURN SAME ROUTE
- 7.1.1.2 BEKKERSDAL MAIN TAXI RANK KHOMO-EA-HLABA (Origin), CARLETONVILLE MAIN TAXI RANK (Destination) -GPWRDMGWTS0535(10001410000M10050385)FROM BEKKERSDAL MAIN RANK, LOAD, TURN LEFT INTO KHOMO-EA-HLABA STREET, PROCEED AND TURN LEFT INTO R28, PROCEED TILL FOUR-WAY STOP (JHB-POTCH), TURN RIGHT INTO N12 WEST, PROCEED AND TURN RIGHT INTO R501, PROCEED UNTIL FOUR-WAY STOP, TURN RIGHT INTO ADNEW STREET, PROCEED OVER RAILWAY LINE INTO AGATE STREET, PROCEED ACROSS ANNAN ROAD, PROCEED INTO ONXY AVENUE, THEN TURN LEFT INTO CARLETONVILLE TAXI RANK, DROP OFF AND LOAD AND BACK THE SAME ROUTE
- 7.1.1.2 BEKKERSDAL MAIN TAXI RANK KHOMO-EA-HLABA (Origin), ELISBURG MINE TAXI RANK (Destination) -GPWRDMGWTS0537(1000141001GW00050386)FROM BEKKERSDAL MAIN RANK, LOAD, TURN LEFT INTO KHOMO-EA-HLABA STREET, PROCEED AND TURN LEFT INTO R28,TURN RIGHT INTO N12, PROCEED STRAIGHT UNTIL TURNING RIGHT INTO ROAD PASSING HILLSHAVEN, TURN LEFT INTO ROAD LEADING TO ELISBURG MINE TAXI RANK, DROP OFF AND LOAD AND RETURN BACK TO BEKKERSDAL PASS WESTONARIA
- 7.1.1.3 BEKKERSDAL MAIN TAXI RANK KHOMO-EA-HLABA (Origin), LIBANON MINE TAXI RANK (Destination) -GPWRDMGWTS0534(1000141001GZ00050383)FROM BEKEKRSDAL MAIN RANK, LOAD, TURN LEFT INTO KHOMO-EA-HLABA STREET, PROCEED AND TURN LEFT INTO R28, TURN RIGHT INTO VANDERBIJL STREET, TURN LEFT AND PROCEED OVER RAILWAY LINE, TURN RIGHT INTO BRIDGES STREET, THEN PROCEED STRAIGHT TO LIBANON MINE TAXI RANK, DROP OFF AND LOAD RETURN USING SAME ROUTE BACK TO BEKKERSDAL
- 7.1.1.3 BEKKERSDAL MAIN TAXI RANK KHOMO-EA-HLABA (Origin), KLOOF MINE TAXI RANK (Destination) -GWRDMGWTS0536(1000141001GX00050384)FROM BEKKERSDAL MAIN RANK, LOAD, TURN LEFT INTO KHOMO-EA-HLABA STREET, PROCEED AND TURN LEFT INTO R28, TURN RIGHT INTO N12, THEN TURN LEFT INTO ROAD PASSING GLENHARVIE, THEN TURN LEFT INTO PRIVATE ROAD LEADING STRAIGHT TO KLOOF MINE TAXI RANK, DROP OFF AND LOAD AND RETURN BACK SAME ROUTE
- 7.1.1.3 WESTONARIA MAIN TAXI RANK (DAVIES STREET) (Origin), WESTERN AREAS MINE MAIN TAXI RANK (Destination) - GPWRDMGWTS0508(1000141001GV00050381)FROM WESTONARIA DAVIES STREET RANK, LOAD, PROCEED INTO PRESIDENT STREET, PROCEED INTO VAN RIEBECK STREET, PROCEED INTO NEPTUNUS STREET, THEN TURN RIGHT INTO R28, PROCEED AND TURN LEFT INTO N12, THEN TURN RIGHT INTO A PRIVATE ROAD LEADING STRAIGHT TO WESTERN AREAS MINE TAXI RANK, DROP OFF AND LOAD AND RETURN THE SAME ROUTE.
- 7.1.1.3 BEKKERSDAL MAIN TAXI RANK KHOMO-EA-HLABA (Origin), LEEUDOORN MINE TAXI RANK (Destination) -GPWRDMGWTS0533(1000141001GY00050382)FROM BEKKERSDAL MAIN RANK, LOAD, TURN LEFT INTO KHOMO-EA-HLABA STREET, PROCEED AND TURN LEFT INTO R28, THEN TURN RIGHT INTO N12, TURN LEFT INTO PRIVATE ROAD PASSING GLENHARVIE, THEN TURN RIGHT INTO LEEUDORN MINE TAXI RANK, DROP 28

OFF AND LOAD. AND RETURN SAME ROUTE

7.1.1.3 BEKKERSDAL MAIN TAXI RANK KHOMO-EA-HLABA (Origin), POORTJIE MAIN TAXI RANK (Destination) -GPWRDMGWTS0516(1000141001H000050380)FROM BEKKERSDAL MAIN RANK KHOMO-EA-HLABA STREET, LOAD, TURN LEFT INTO R28, PROCEED PAST SIMUNYE SETTLEMENT, PROCEED PASS FOUR WAY STOP, PROCEED ALONG R28 TO ENGEN GARAGE, DROP OFF AND PICK UP, THEN PROCEED STRAIGHT ALONG A ROAD LEADING TO VEREENIGING THEN TURN LEFT INTO A ROAD LEADING TO POORTJIE TAXI RANK, DROP OFF AND LOAD AND RETURN THE SAME ROUTE.

- 1) AOGPGP0110106 2) JF TEIXEIRA DIAS 6612145085086
- 3) 710 KGOMOYAHLABA STREET, BEKKERSDAL, WESTONARIA, 1779 GREATER WESTONARIA TRANSPORT SERVICES
 5) 1 x 13 (Seating)

Gazette Number: WR30 (18 Apr 2012)

- 4) not available New OL
- 6)
- 7.1.) Proposed List of Routes
- 7.1.1.) Minibus taxi-type service
- (. i. i.) Minibus taxi-type service
- 7.1.1.1. BEKKERSDAL MAIN TAXI RANK KHOMO-EA-HLABA (Origin), KLOOF MINE TAXI RANK (Destination) -GWRDMGWTS0536(1000141001GX00050384)FROM BEKKERSDAL MAIN RANK, LOAD, TURN LEFT INTO KHOMO-EA-HLABA STREET, PROCEED AND TURN LEFT INTO R28, TURN RIGHT INTO N12, THEN TURN LEFT INTO ROAD PASSING GLENHARVIE, THEN TURN LEFT INTO PRIVATE ROAD LEADING STRAIGHT TO KLOOF MINE TAXI RANK, DROP OFF AND LOAD AND RETURN BACK SAME ROUTE
- 7.1.1.2. BEKKERSDAL MAIN TAXI RANK KHOMO-EA-HLABA (Origin), CARLETONVILLE MAIN TAXI RANK (Destination) -GPWRDMGWTS0535(10001410000M10050385)FROM BEKKERSDAL MAIN RANK, LOAD, TURN LEFT INTO KHOMO-EA-HLABA STREET, PROCEED AND TURN LEFT INTO R28, PROCEED TILL FOUR-WAY STOP (JHB-POTCH), TURN RIGHT INTO N12 WEST, PROCEED AND TURN RIGHT INTO R501, PROCEED UNTIL FOUR-WAY STOP, TURN RIGHT INTO ADNEW STREET, PROCEED OVER RAILWAY LINE INTO AGATE STREET, PROCEED ACROSS ANNAN ROAD, PROCEED INTO ONXY AVENUE, THEN TURN LEFT INTO CARLETONVILLE TAXI RANK, DROP OFF AND LOAD AND BACK THE SAME ROUTE
- 7.1.1.3. BEKKERSDAL MAIN TAXI RANK KHOMO-EA-HLABA (Origin), ELISBURG MINE TAXI RANK (Destination) -GPWRDMGWTS0537(1000141001GW00050386)FROM BEKKERSDAL MAIN RANK, LOAD, TURN LEFT INTO KHOMO-EA-HLABA STREET, PROCEED AND TURN LEFT INTO R28,TURN RIGHT INTO N12, PROCEED STRAIGHT UNTIL TURNING RIGHT INTO ROAD PASSING HILLSHAVEN, TURN LEFT INTO ROAD LEADING TO ELISBURG MINE TAXI RANK, DROP OFF AND LOAD AND RETURN BACK TO BEKKERSDAL PASS WESTONARIA
- 7.1.1.4. BEKKERSDAL MAIN TAXI RANK KHOMO-EA-HLABA (Origin), VENTERSPOST AND TOWNSHIP PICK UP POINT NEXT TO POST OFFICE (Destination) - GPWRDMGWTS0532(1000141001H100050387)FROM BEKKERSDAL MAIN RANK, LOAD, TURN LEFT INTO KHOMO-EA-HLABA STREET, PROCEED STRAIGHT AND PASS THE R28, TURN RIGHT INTO A ROAD LEADING TO VENTERSPOST, PROCEED AND DROP OFF AT STOP SIGN, TURN RIGHT INTO VENTERSPOST PRIVATE ROAD, PROCEED AND ENTER VENTERSPOST TOWNSHIP TEMPORARY TAXI RANK NEXT TO POST OFFICE, DROP OFF AND LOAD. RETURN BACK THE SAME ROUTE
- 7.1.1.5. BEKKERSDAL MAIN TAXI RANK KHOMO-EA-HLABA (Origin), LERATON HOSPITAL TAXI RANK (Destination) -GPWRDMGWTS0531(1000141001H910050388)FROM BEKKERSDAL MAIN RANK, LOAD, TURN LEFT INTO KHOMO-EA-HLABA STREET, TURN LEFT INTO PANYA-PANYA STREET, PROCEED TO THE NORTH WEST EXIT, TURN RIGHT INTO THE ROAD BETWEEN R28 & R558, THEN STRAIGHT AND TURN LEFT INTO R559. THEN STRAIGHT AND PASS A FOURWAY STOP, AND LEFT INTO LERATONG HOSPITAL MAIN TAXI RANK, DROP OFF AND LOAD. AND RETURN SAME ROUTE
- 7.1.1.6. BEKKERSDAL MAIN TAXI RANK KHOMO-EA-HLABA (Origin), COOKE 1, 2,3 & DOORNKOP MINE TAXI RANK (Destination) - GPWRDMGWTS0530(1000141001HA10050389)FROM BEKKERSDAL MAIN RANK, LOAD, TURN LEFT INTO KHOMO-EA-HLABA STREET, TURN LEFT INTO PANYA-PANYA STREET, THEN PROCEED TOWARDS THE NORTH-WEST, EXIT INTO THE ROAD BETWEEN R28 & R559, THEN TURN RIGHT INTO COOKE 2 MINE RANK, DROP OFF AND LOAD, PROCEED TO COOKE 3 MINE RANK, DROP OFF AND LOAD,PROCEED TO COOKE 1 MINE RANK, DROP OFF AND LOAD,RETURN BACK TO R559, PROCEED AND TURN LEFT INTO R558, PROCEED AND RETURN THE SAME ROUTE TO BEKKERSDAL
- 7.1.1.7. BEKKERSDAL MAIN TAXI RANK KHOMO-EA-HLABA (Origin), LENASIA & BARA MAIN TAXI RANK (STATRADE ROUTE MALL) (Destination) - GPWRDMGWTS0521(1000141001H200050390)FROM BEKKERSDAL MAIN RANK, RIGHT INTO KHOMO-EA-HLABA STREET, LOAD, THEN TURN LEFT INTO R28, THEN TURN LEFT INTO N12 LEADING TO JOHANNESBURG, THEN TURN RIGHT INTO R558 LEADING TO LENASIA, THEN TURN LEFT AND PROCEED OVER THE RAILWAY CROSSING, PROCEED TO MAIN RANK TRADE ROUTE MALL, DROP OFF, THEN BACK TO N12 LEADING TO JOHANNESBURG, THEN TURN LEFT INTO OLD POTCHEFSTROOM ROAD, STRAIGHT, PASS PROTEA GARDENS MALL, DROP OFF, PROCEED TO MOROKA POLICE STATION, DROP OFF ALONG THE ROAD, PROCEED TO PIMVILLE, DROP OFF, PROCEED TO BARAGWANATH TAXI RANK, DROP OFF AND LOAD AND RETURN THE SAME ROUTE.

- 7.1.1.8. BEKKERSDAL MAIN TAXI RANK KHOMO-EA-HLABA (Origin), WESTERN AREAS MINE MAIN TAXI RANK (Destination) - GPWRDMGWTS0517(1000141001GV00050391)FROM BEKKERSDAL MAIN RANK KHOMO-EA-HLABA STREET, LOAD, TURN LEFT INTO R28 PROCEED, PROCEED PAST SIMUNYE SETTLEMENT, PROCEED TO FOUR WAY STOP, DROP OFF AND LOAD THEN TURN LEFT INTO N12, THEN TURN RIGHT INTO A PRIVATE ROAD LEADING STRAIGHT TO WESTERN AREAS MINE TAXI RANK, DROP OFF AND LOAD AND RETURN THE SAME ROUTE
- 7.1.1.9. BEKKERSDAL MAIN TAXI RANK KHOMO-EA-HLABA (Origin), WESTONARIA MAIN TAXI RANK (EDWARD STREET) (Destination) - GPWRDMGWTS0505(1000141001GU00050392)FROM BEKKERSDAL MAIN TAXI RANK, LOAD, TURN RIGHT INTO KHOMO-EA-HLABA STREET, PROCEED AND TURN LEFT INTO R28, PROCEED AND TURN RIGHT INTO VAN DER BEIJL STREET. DROP OFF AND PICK UP, PROCEED TO GRINAKER, DROP OFF AND PICK UP, THEN TURN LEFT TO RAILWAY CROSSING, THEN TURN RIGHT INTO INDUSTRIAL AREA INTO DARFCALL STREET, PROCEED AND TURN LEFT INTO EDWARD AVENUE, PROCEED AND TURN RIGHT INTO THE WESTONARIA EDWARD STREET TAXI RANK. DROP OFF AND LOAD.

RETURN THE SAM EROUTE

ALTERNATIVELY: FROM R28, DROP OFF AT REAKAGA ROAD, PROCEED AND TURN BACK INTO EDWARD STREET, PROCEED ON EDWARD AND DROP OFF ALONG THE ROAD, PROCEED UNTIL YOU EBTER THE WESTONARION EDWARD STREET TAXI RANK

- 7.1.1.1 BEKKERSDAL MAIN TAXI RANK KHOMO-EA-HLABA (Origin), CARLETONVILLE MAIN TAXI RANK (Destination) -GPWRDMGWTS0529(10001410000M10050393)FROM BEKKERSDAL TAXI RANK ON KHOMO-EA-HLABA STREET, LOAD, TURN LEFT INTO R28, PROCEED PAST SIMUNYE SETTLEMENT UNTIL FOURWAY STOP (JOHANNESBURG-POTCHEFSTROOM). TURN RIGHT INTO N12 WEST, PROCEED AND TURN RIGHT INTO R501, PROCEED TO COROBRICK, DROP OFF, PROCEED TO EAST-DRIEFONTEIN ROAD, DROP OFF, PROCEED TO WEST-DRIEFONTEIN ROAD, DROP OFF, PROCEED TO FOURWAY STOP, TURN RIGHT INTO AGNEW ROAD, PROCEED OVER RAILWAY LINE INTO AGATE STREET, PROCEED PASS ANNAN ROAD, THEN TURN INTO ONXY AVENUE, AND THEN TURN LEFT INTO CARLETONVILLE TAXI RANK, DROP OFF AND LOAD AND BACK THE SAME ROUTE
- 7.1.1.1 BEKKERSDAL MAIN TAXI RANK KHOMO-EA-HLABA (Origin), JOHANNESBURG WANDERES MAIN RANK (Destination) - GPWRDMGWTS0524(1000141001H600050394)FROM BEKKERSDAL TAXI RANK, LOAD, PROCEED INTO KHOMO-EA-HLABA STREET, PROCEED PASS BEKKERSDAL WEST CLINIC UNTIL STOP SIGN, TURN RIGHT INTO R28. AT THE FOUR-WAY STOP, TURN LEFT INTO N12, PROCEED PASS ZUURBEKOM GARAGE, DROP OFF AND PICK UP, PROCEED TO LENZ N12 ROBOT, DROP OFF ALONG THE ROAD, PROCEED PASS THE SOWETO TURN-OFF, PROCEED ON N12, TURN LEFT INTO M2 EAST AND THEN TURN INTO RISSIK STREET. TURN RIGHT INTO BREE STREET AND THEN TURN LEFT INTO WANDERERS STREET, PROCEED AND ENTER WANDERES TAXI RANK, DROP OFF AND LOAD AND BACK THE SAME ROUTE.
- 7.1.1.1 BEKKERSDAL MAIN TAXI RANK KHOMO-EA-HLABA (Origin), MACHAENENG TAXI RANK (Destination) -GPWRDMGWTS0547(1000141001H800050395)FROM BEKKERSDAL TAXI RANK, LOAD, TURN LEFT INTO KHOMO-EA-HLABA STREET, PROCEED AND TURN LEFT INTO R28 TO VEREENIGING, PROCEED AND PASS THE JHB-POTCH FOUR-WAY STOP. PROCEED ON R28 AND TURN LEFT INTO GOLDEN HIGHWAY, AND TURN RIGHT INTO EVATON. COLLECT HAWKERS FROM THE FOLLOWING ADDRESS – 293 AVENDAL RD, 276 BATES ROAD, 293 WEST ROAD, 380 AVONDAL ROAD, 277 AVONDAL RD BACK THE SAME ROUTE
- 7.1.1.1 WESTONARIA MAIN TAXI RANK (FORGES STREET) (Origin), RANDFONTEIN STATION MAIN TAXI RANK (Destination) - GPWRDMGWTS0501(1001GT1001G110050397)FROM WESTONARIA FORBES STREET MAIN TAXI RANK, LOAD, PROCEED INTO FORBES STREET, PROCEED INTO BOTHA STREET, PROCEED TO EDWARD STREET, PROCEED INTO R28, DROP-OFF AND LOAD NEXT TO SEGAETSHO ROAD, PROCEED TO NGQONYELA STREET, DROP -OFF AND PICK UP, PROCEED TO FOUR WAYS STOP, DROP OFF, PROCEED TO RANDFONTEIN MAIN REEF ROAD AND THEN TURN LEFT INTO TWEEDE STREET, TURN RIGHT INTO VILLAGE STREET, DROP OFF, PROCEED TO SUTHERLAND STREET, TURN RIGHT INTO RANDFONTEIN STATION MAIN TAXI RANK, DROP OFF AND LOAD. RETURN THE SAME ROUTE
- 7.1.1.1 BEKKERSDAL MAIN TAXI RANK KHOMO-EA-HLABA (Origin), RANDFONTEIN STATION MAIN TAXI RANK (Destination) - GPWRDMGWTS0525(1000141001G110050398)FROM KHOMO-EA-HLABA STREET, LOAD, TURN RIGHT INTO R28 TO RANDFONTEIN, PROCEED TO PELZVALLEY ROAD, DROP OFF AND PICK UP ALONG THE ROAD, PROCEED TO SEGAETSHO ROAD, DROP OFF AND PICK UP, PROCEED TO NGQONYELA STREET, DROP OFF AND PICK UP, PROCEED TO FOUR WAY STOP, DROP OFF, PROCEED TO RANDFONTEIN MAIN REEF ROAD, TURN LEFT INTO TWEEDE STREET, AND TURN RIGHT INTO VILLAGE STREET, DROP OFF, PROCEED

TO SUTHERLAND STREET, TURN LEFT AND ENTER RANDFONTEIN STATION MAIN TAXI RANK, DROP OFF AND LOAD AND RETURN SAME ROUTE.

- 7.1.1.1 WESTONARIA MAIN TAXI RANK (DAVIES STREET) (Origin), LEEUDOORN MINE TAXI RANK (Destination) -GPWRDMGWTS0512(1000VO1001GY00050399)FROM WESTONARIA DAVIES STREET MAIN RANK, LOAD, TURN LEFT INTO PRESIDENT STEIN STREET, PROCEED AND TURN RIGHT INTO VAN BIEBEEK STREET, TURN RIGHT INTO JAN BLIGNAUT ROAD, PROCEED AND JOIN N12 LEADING TO POTCEFSTROOM, THEN TURN LEFT INTO A PRIVATE ROAD, DROP OFF AND LOAD, PROCEED PASS GLENHARVIE, THEN TURN RIGHT INTO A PRIVATE ROAD LEADING TO LEEUDORN MINE TAXI RANK, DROP OFF AND LOAD AND RETURN THE SAME ROUTE
- 7.1.1.1 WESTONARIA MAIN TAXI RANK (DAVIES STREET) (Origin), POORTJIE MAIN TAXI RANK (Destination) -GPWRDMGWTS0515(1000VO1001H000050400)FROM WESTONARIA DAVIES STREET RANK, LOAD, PROCEED INTO PRESIDENT STREET, PROCEED INTO NEPTUNUS STREET, THEN TURN RIGHT INTO R28, PROCEED PASS FOUR WAY STOP, ALONG R28 DROP OFF, PROCEED TO ENGEN GARAGE DROP OFF AND PICK UP, PROCEED TO JACHFONTEIN, DROP OFF AND PICK UP, PROCEED AND TURN LEFT INTO A ROAD LEADING TO POORTJIE MAIN RANK, DROP OFF AND LOAD AND RETURN THE SAME ROUTE
- 7.1.1.1 BEKKERSDAL MAIN TAXI RANK KHOMO-EA-HLABA (Origin), WESTERN AREAS MINE MAIN TAXI RANK (Destination) - GPWRDMGWTS0538(1000VO1001GV00050401)FROM BEKKERSDAL MAIN TAXI RANK, LOAD, TURN LEFT INTO KHOMO-EA-HLABA STREET, TURN LEFT INTO R28, PROCEED PAST SIMUNYE SETTLEMENT, TURN LEFT INTO N12, THEN TURN RIGHT INTO PRIVATE ROAD LEADING TO WESTERN AREAS MINE TAXI RANK, DROP OFF AND LOAD. AND RETURN THE SAME ROUTE
- 7.1.1.1 WESTONARIA MAIN TAXI RANK (DAVIES STREET) (Origin), ELISBURG MINE TAXI RANK (Destination) -GPWRDMGWTS0509(1000VO1001GW00050402)FROM WESTONARIA DAVIES STREET RANK, LOAD, PROCEED INTO PRESIDENT STREET, PROCEED INTO VAN RIEBEECK STREET, PROCEED INTO NEPTUNUS STREET, THEN TURN RIGHT INTO R28, PROCEED PASS FOUR WAY STOP, DROP OFF AND PICK UP ALONG R28, PROCEED INTO R28 ROAD LEADING TO VEREENIGING, THEN TURN RIGHT INTO A PRIVATE ROAD PASSING HILLSHAVEN, DROP OFF AND PICK UP, THEN PROCEED INTO D1520 ROAD, TURN LEFT INTO A PRIVATE ROAD LEADING TO ELISBURG MINE TAXI RANK. DROP OFF AND LOAD AND RETURN THE SAME ROUTE.
- 7.1.1.1 WESTONARIA MAIN TAXI RANK (DAVIES STREET) (Origin), LENASIA & BARA STATION MAIN TAXI RANK (TRADE ROUTE MALL) (Destination) GPWRDMGWTS0522(1000VO1001H300050403)FROM WESTONARIA DAVIES STREET RANK, LOAD, PROCEED INTO PRESIDENT STREET, PROCEED INTO VAN RIEBEECK STREET, PROCEED INTO NEPUTUNUS STREET, TURN RIGHT INTO R28, THEN LEFT INTO N12, PROCEED TO ZUURBEKOM GARAGE, DROP OFF AND LOAD, PROCEED INTO R558, LEADING TO LENASIA, PROCEED OVER THE RAILWAY CROSSING, PROCEED TO TRADE ROUTE MALL MAIN RANK, DROP OFF BACK, RETURN BACK TO N12 LEADING TO JOHANNESBURG, THEN TURN LEFT INTO OLD POTCHEFSTROOM ROAD, PROCEED TO PROTEA GARDEN MALL, DROP OFF, PROCEED TO MOROKA POLICE STATION, DROP OFF ALONG THE ROAD, PROCEED TO PIMVILLE, DROP OFF ALONG THE ROAD, PROCEED TO BARAGWANATH TAXI RANK, DROP OFF AND LOAD. AND RETURN THE SAME ROUTE
- 7.1.1.2 WESTONARIA MAIN TAXI RANK (DAVIES STREET) (Origin), KLOOF MINE TAXI RANK (Destination) -GPWRDMGWTS0510(1000VO1001GX00050404)FROM WESTONARIA DAVIES STREET TAXI RANK, LOAD, TURN LEFT INTO PRESIDENT STYN STREET, TURN RIGHT INTO VAN RIEBEECK STREET, TURN RIGHT INTO JAN BLIGNAUT STREET, THEN TURN RIGHT INTO N12 LEADING TO POTCHEFSTROOM, THEN TURN LEFT INTO A PRIVATE ROAD, DROP OFF AND PICK UP, TURN LEFT INTO BURNSKLOOF DRIVE, DROP OFF NEXT TO TOTAL GARAGE, PROCEED AND TURN LEFT INTO WATERKLOOF STREET, PROCEED PASS FOURWAY STOP, TURN RIGHT INTO BLOMSKLOOF DRIVE, PROCEED AND DROP OFF AND PICK UP AT SPAR, PROCEED AND TURN RIGHT INTO BULILIERSKLOOF STREET, DROP OFF, PROCEED AND TURN LEFT INTO PROTEA AVENUE, DROP OFF, TURN BACK AT PINE STREET AND RETURN ALONG PROTEA AVENUE, TURN LEFT INTO GLENHARVIE ROAD, PROCEED PASS KLOOF MINE MAIN OFFICES, PROCEED AND TURN LEFT INTO THE KLOOF OLD POST OFFICES, PROCEED AND TURN RIGHT INTO THE MINE MAIN GATE, PROCEED INTO THE MINE TAXI RANK, DROP OFF AND LOAD.RETURN THE SAME ROUTE
- 7.1.1.2 WESTONARIA MAIN TAXI RANK (EDWARD STREET) (Origin), COOKE 3 MINE TAXI RANK (Destination) -GPWRDMGWTS0527(1001GU1001HB10050405)FROM WESTONARIA EDWARD STREET MAIN TAXI RANK, LOAD, TURN RIGHT FORBES STREET, PROCEED AND TURN LEFT INTO VAN REEBIEK STREET, TURN LEFT INTO NEPTUNUS STREET, TURN RIGHT INTO R28, TURN LEFT INTO N12, PROCEED PASS SIMUNYE EXT 4, TURN LEFT INTO COOK SECTION PRIVATE RD, PROCEED ACROSS RAILWAY LINE, PROCEED AND ENTER COOK 3 MINE TAXI RANK, DROP OFF AND LOAD.

RETURN THE SAME ROUTE

- 7.1.1.2 WESTONARIA MAIN TAXI RANK (DAVIES STREET) (Origin), VENTERSPOST AND TOWNSHIP PICK UP POINT NEXT TO POST OFFICE (Destination) - GPWRDMGWTS0520(1001GU1001H100050406)FROM WESTONARIA FORBES RANK, LOAD, TURN LEFT INTO FORBES STREET, THEN LEFT INTO CONDRINGTON STREET, THEN RIGHT OVER THE RAILWAY CROSSING, PROCEED AND TURN LEFT INTO VANDERBIJL STREET, PROCEED STRAIGHT TO VENTERPOST MINE, DROP OFF AND LOAD, THEN PROCEED TO VENTERPOST TOWNSHIP, DROP OFF AND LOAD. AND RETURN THE SAME ROUTE.
- 7.1.1.2 WESTONARIA MAIN TAXI RANK (DAVIES STREET) (Origin), RANDFONTEIN STATION MAIN TAXI RANK (Destination) - GPWRDMGWTS0526(1001GT1001G110050407)FROM FORBES STREET TAXI RANK, LOAD, PROCEED INTO FORBES STREET, PROCEED INTO BOTHA STREET, PROCEED UP TO EDWARDS STREET, TURN RIGHT INTO R28, PROCEED TO PEZVALLEY ROAD, DROP OFF, PROCEED TO SEGAETSHO ROAD DROP OFF, PROCEED TO NGQONYELA STREET, DROP OFF, PROCEED TO FOUR-WAY STOP, DROP OFF, PROCEED TO MAIN REEF ROAD IN RANDFONTEIN, TURN LEFT INTO TWEEDE STREET, TURN RIGHT INTO VILLAGE STREET, DROP OFF, PROCEED TO SUTHERLAND STREET, TURN LEFT INTO RANDFONTEIN STATION TAXI RANK, DROP OFF AND LOAD AND RETURN THE SAME ROUTE.
- 7.1.1.2 BEKKERSDAL MAIN TAXI RANK KHOMO-EA-HLABA (Origin), LEEUDOORN MINE TAXI RANK (Destination) -GPWRDMGWTS0511(1001H51001GY00051613)FROM BEKKERSDAL MAIN TAXI RANK, LOAD, TURN RIGHT INTO KHOMO-EA-HLABA STREET, PROCEED TO R28 ROAD, TURN LEFT INTO R28, THEN TURN RIGHT INTO N12, LEADING TO POTCHEFSTROOM, THEN TURN LEFT INTO A PRIVATE ROAD, DROP OFF AND LOAD, PROCEED PASS GLENHARVIE, THEN TURN RIGHT INTO A PRIVATE ROAD LEADING TO LEEUDORN MINE TAXI RANK DROP OFF AND LOAD AND RETURN THE SAME ROUTE.
- 7.1.1.2 WESTONARIA MAIN TAXI RANK (DAVIES STREET) (Origin), LIBANON MINE TAXI RANK (Destination) -GPWRDMGWTS0514(1000VO1001GZ00051614)FROM WESTONARIA DAVIES STREET TAXI RANK, LOAD, TURN LEFT INTO PRESIDENT STYN STREET, TURN RIGHT INTO BOTHA STREET WHICH JOINS BRIDGES STREET, THEN PROCEED STRAIGHT TO LIBANON MINE TAXI RANK. DROP OFF AND LOAD. AND RETURN THE SAME ROUTE
- 7.1.1.2 WESTONARIA MAIN TAXI RANK (DAVIES STREET) (Origin), CARLETONVILLE MAIN TAXI RANK (Destination) -GPWRDMGWTS0528(1000VO10000M10051617)FROM DAVIES STREET TAXI RANK, LOAD, PROCEED INTO ALLEN STREET, TURN RIGHT INTO BOTHA STREET, TURN LEFT INTO LIBANON GOLD MINE PRIVATE ROAD, THEN TURN RIGHT INTO N12 (JOHANNESBURG-POTCHEFSTROOM ROAD), THEN TURN RIGHT INTO R501, PROCEED PASS COROBRICK, DROP OFF, PROCEED TO EAST-DRIEFONTEIN ROAD, DROP OFF, PROCEED TO WEST-DRIEFONTEIN ROAD, DROP OFF, PROCEED TO FOUR WAY STOP, TURN INTO AGNEW STREET, PROCEED OVER RAILWAY LINE INTO AGATE STREET,PROCEED PASS ANNAN ROAD, THEN TURN INTO ONYX AVENUE, THEN TURN LEFT INTO CARLETONVILLE TAXI RANK, DROP OFF AND LOAD. AND BACK SAME ROUTE.
- 7.1.1.2 BEKKERSDAL MAIN TAXI RANK KHOMO-EA-HLABA (Origin), LIBANON MINE TAXI RANK (Destination) -GPWRDMGWTS0513(1001H51001GZ00050376)FROM BEKEKRSDAL MAIN RANK, LOAD, TURN LEFT INTO KHOMO-EA-HLABA STREET, PROCEED TO R28 ROAD,TURN LEFT INTO R28, TURN RIGHT INTO VANDERBIJL STREET, TURN LEFT AND PROCEED OVER THE RAIL-WAY CROSSING,THEN TURN RIGHT AND LEFT THEN PROCEED STRAIGHT AND TURN RIGHT INTO BRIDGES STREET, PROCEED STRAIGHT TO LIBANON MINE TAXI RANK, DROP OFF AND LOAD RETURN USING SAME ROUTE BACK TO BEKKERSDAL
- 7.1.1.2 BEKKERSDAL MAIN TAXI RANK KHOMO-EA-HLABA (Origin), POORTJIE MAIN TAXI RANK (Destination) -GWRDMGWTS0539(1001H51001H000050377)FROM BEKKERSDAL KHOMO-EA-HLABA TAXI RANK, LOAD, TURN LEFT INTO KHOMO-EA-HLABA STREET, PROCEED AND TURN LEFT INTO R28, PROCEED PASS FOURWAY STOP (JHB-POTCH), PROCEED ON R28 AND ENTER POORTJIE MAIN TAXI RANK, DROP OFF AND LOAD AND BACK USING SAME ROUTE TO BEKKERSDAL VIA WESTONARIA
- 7.1.1.2 BEKKERSDAL MAIN TAXI RANK KHOMO-EA-HLABA (Origin), KLOOF MINE TAXI RANK (Destination) -GPWRDMGWTS0519(1001H51001GX00050378)FROM BEKKERSDAL MAIN RANK INTO KHOMO-EA-HLABA STREET, LOAD, TURN LEFT INTO R28, PROCEED PAST SIMUNYE SETTLEMENT INTO FOURWAY STOP, THEN TURN RIGHT INTO N12, PROCEED TILL PROTEA, DROP OFF AND LOAD ALONG THE ROAD, PROCEED TILL LIBANON PRIVATE ROAD, DROP OFF AND PICK UP ALONG THE ROAD, PROCEED AND TURN LEFT INTO GLENHARVIE PRIVATE ROAD, PROCEED AND TURN LEFT INTO BARNSKLOOF DRIVE, DROP OFF AND PICK UP NEXT TO TOTAL GARAGE, PROCEED AND DROP OFF ALONG THE ROAD TILL STOP SIGN, THEN TURN LEFT INTO WATERSKLOOF STREET, PROCEED PASSING FOUR-WAY STOP, TURN RIGHT INTO BLOMSKLOOF STREET, DROP OFF AND PICK UP AT SPAR, PROCEED AND TURN RIGHT INTO DEVILLIERS KLOOF STREET,

DROP OFF AND PICK UP TILL T-JUNCTION, TURN LEFT INTO PROTEA STREET, PROCEED AND DROP OFF/PICK UP TILL PINE STREET AND RETURN THE SAME ROUTE, TURN LEFT INTO GLENHARVIE/KLOOF PRIVATE ROAD, PROCEED PASS KLOOF MINE OFFICES, DROP OFF AND PICK UP ALONG THE ROAD, PROCEED TO THREE WAY STOP AND TURN LEFT INTO KLOOF MINE TAXI RANK, DROP OFF AND LOAD AND BACK THE SAME ROUTE.

- 7.1.1.3 BEKKERSDAL MAIN TAXI RANK KHOMO-EA-HLABA (Origin), ELISBURG MINE TAXI RANK (Destination) -GPWRDMGWTS0518(1000141001GW00050379)FROM BEKKERSDAL MAIN RANK INTO KHOMO-EA-HLABA STREET, LOAD; PROCEED TO R28 ROAD, TURN LEFT INTO R28, THEN PROCEED STRAIGHT AND CROSS THE FOUR WAY STOP, DROP OFF AND PICK UP, THEN TURN RIGHT INTO A ROAD WHICH PASSES HILLSHAVEN, THEN TURN LEFT INTO A ROAD LEADING TOWARD THE MINE AND TURN LEFT INTO A PRIVATE MINE ROAD LEADING TO ELISBURG MINE RANK AND RETURN THE SAME ROUTE
- 7.1.1.3 BEKKERSDAL MAIN TAXI RANK KHOMO-EA-HLABA (Origin), POORTJIE MAIN TAXI RANK (Destination) -GPWRDMGWTS0516(1000141001H000050380)FROM BEKKERSDAL MAIN RANK KHOMO-EA-HLABA STREET, LOAD, TURN LEFT INTO R28, PROCEED PAST SIMUNYE SETTLEMENT, PROCEED PASS FOUR WAY STOP, PROCEED ALONG R28 TO ENGEN GARAGE, DROP OFF AND PICK UP, THEN PROCEED STRAIGHT ALONG A ROAD LEADING TO VEREENIGING THEN TURN LEFT INTO A ROAD LEADING TO POORTJIE TAXI RANK, DROP OFF AND LOAD AND RETURN THE SAME ROUTE.
- 7.1.1.3 WESTONARIA MAIN TAXI RANK (DAVIES STREET) (Origin), WESTERN AREAS MINE MAIN TAXI RANK (Destination) - GPWRDMGWTS0508(1000141001GV00050381)FROM WESTONARIA DAVIES STREET RANK, LOAD, PROCEED INTO PRESIDENT STREET, PROCEED INTO VAN RIEBECK STREET, PROCEED INTO NEPTUNUS STREET, THEN TURN RIGHT INTO R28, PROCEED AND TURN LEFT INTO N12, THEN TURN RIGHT INTO A PRIVATE ROAD LEADING STRAIGHT TO WESTERN AREAS MINE TAXI RANK, DROP OFF AND LOAD AND RETURN THE SAME ROUTE.
- 7.1.1.3 BEKKERSDAL MAIN TAXI RANK KHOMO-EA-HLABA (Origin), LEEUDOORN MINE TAXI RANK (Destination) -GPWRDMGWTS0533(1000141001GY00050382)FROM BEKKERSDAL MAIN RANK, LOAD, TURN LEFT INTO KHOMO-EA-HLABA STREET, PROCEED AND TURN LEFT INTO R28, THEN TURN RIGHT INTO N12, TURN LEFT INTO PRIVATE ROAD PASSING GLENHARVIE, THEN TURN RIGHT INTO LEEUDORN MINE TAXI RANK, DROP OFF AND LOAD. AND RETURN SAME ROUTE
- 7.1.1.3 BEKKERSDAL MAIN TAXI RANK KHOMO-EA-HLABA (Origin), LIBANON MINE TAXI RANK (Destination) -GPWRDMGWTS0534(1000141001GZ00050383)FROM BEKEKRSDAL MAIN RANK, LOAD, TURN LEFT INTO KHOMO-EA-HLABA STREET, PROCEED AND TURN LEFT INTO R28, TURN RIGHT INTO VANDERBIJL STREET, TURN LEFT AND PROCEED OVER RAILWAY LINE, TURN RIGHT INTO BRIDGES STREET, THEN PROCEED STRAIGHT TO LIBANON MINE TAXI RANK, DROP OFF AND LOAD RETURN USING SAME ROUTE BACK TO BEKKERSDAL

1) AOGPGP0110108 2) SJ MASHALA 4810060257084 5	3) 584 MISHELL STREET, BEKKERSDAL, WESTONARIA, 1759 GREATER WESTONARIA TRANSPORT SERVICES	
4) not available New OL	5) 1 x 13 (Seating)	
6)	Gazette Number: WR30 (18 Apr 2012)	

- 7.1.) Proposed List of Routes
- 7.1.1.) Minibus taxi-type service
- 7.1.1.1. BEKKERSDAL MAIN TAXI RANK KHOMO-EA-HLABA (Origin), LEEUDOORN MINE TAXI RANK (Destination) -GPWRDMGWTS0533(1000141001GY00050382)FROM BEKKERSDAL MAIN RANK, LOAD, TURN LEFT INTO KHOMO-EA-HLABA STREET, PROCEED AND TURN LEFT INTO R28, THEN TURN RIGHT INTO N12, TURN LEFT INTO PRIVATE ROAD PASSING GLENHARVIE, THEN TURN RIGHT INTO LEEUDORN MINE TAXI RANK, DROP OFF AND LOAD. AND RETURN SAME ROUTE
- 7.1.1.2. BEKKERSDAL MAIN TAXI RANK KHOMO-EA-HLABA (Origin), LIBANON MINE TAXI RANK (Destination) -GPWRDMGWTS0534(1000141001GZ00050383)FROM BEKEKRSDAL MAIN RANK, LOAD, TURN LEFT INTO KHOMO-EA-HLABA STREET, PROCEED AND TURN LEFT INTO R28, TURN RIGHT INTO VANDERBIJL STREET, TURN LEFT AND PROCEED OVER RAILWAY LINE, TURN RIGHT INTO BRIDGES STREET, THEN PROCEED

5

STRAIGHT TO LIBANON MINE TAXI RANK, DROP OFF AND LOAD RETURN USING SAME ROUTE BACK TO BEKKERSDAL

- 7.1.1.3. BEKKERSDAL MAIN TAXI RANK KHOMO-EA-HLABA (Origin), POORTJIE MAIN TAXI RANK (Destination) -GPWRDMGWTS0516(1000141001H000050380)FROM BEKKERSDAL MAIN RANK KHOMO-EA-HLABA STREET, LOAD, TURN LEFT INTO R28, PROCEED PAST SIMUNYE SETTLEMENT, PROCEED PASS FOUR WAY STOP, PROCEED ALONG R28 TO ENGEN GARAGE, DROP OFF AND PICK UP, THEN PROCEED STRAIGHT ALONG A ROAD LEADING TO VEREENIGING THEN TURN LEFT INTO A ROAD LEADING TO POORTJIE TAXI RANK, DROP OFF AND LOAD AND RETURN THE SAME ROUTE.
- 7.1.1.4. WESTONARIA MAIN TAXI RANK (DAVIES STREET) (Origin), WESTERN AREAS MINE MAIN TAXI RANK (Destination) - GPWRDMGWTS0508(1000141001GV00050381)FROM WESTONARIA DAVIES STREET RANK, LOAD, PROCEED INTO PRESIDENT STREET, PROCEED INTO VAN RIEBECK STREET, PROCEED INTO NEPTUNUS STREET, THEN TURN RIGHT INTO R28, PROCEED AND TURN LEFT INTO N12, THEN TURN RIGHT INTO A PRIVATE ROAD LEADING STRAIGHT TO WESTERN AREAS MINE TAXI RANK, DROP OFF AND LOAD AND RETURN THE SAME ROUTE.
- 7.1.1.5. BEKKERSDAL MAIN TAXI RANK KHOMO-EA-HLABA (Origin), ELISBURG MINE TAXI RANK (Destination) -GPWRDMGWTS0518(1000141001GW00050379)FROM BEKKERSDAL MAIN RANK INTO KHOMO-EA-HLABA STREET, LOAD; PROCEED TO R28 ROAD, TURN LEFT INTO R28, THEN PROCEED STRAIGHT AND CROSS THE FOUR WAY STOP, DROP OFF AND PICK UP, THEN TURN RIGHT INTO A ROAD WHICH PASSES HILLSHAVEN, THEN TURN LEFT INTO A ROAD LEADING TOWARD THE MINE AND TURN LEFT INTO A PRIVATE MINE ROAD LEADING TO ELISBURG MINE RANK AND RETURN THE SAME ROUTE
- 7.1.1.6. BEKKERSDAL MAIN TAXI RANK KHOMO-EA-HLABA (Origin), KLOOF MINE TAXI RANK (Destination) -GPWRDMGWTS0519(1001H51001GX00050378)FROM BEKKERSDAL MAIN RANK INTO KHOMO-EA-HLABA STREET, LOAD, TURN LEFT INTO R28, PROCEED PAST SIMUNYE SETTLEMENT INTO FOURWAY STOP, THEN TURN RIGHT INTO N12, PROCEED TILL PROTEA, DROP OFF AND LOAD ALONG THE ROAD, PROCEED TILL LIBANON PRIVATE ROAD, DROP OFF AND PICK UP ALONG THE ROAD, PROCEED AND TURN LEFT INTO GLENHARVIE PRIVATE ROAD, PROCEED AND TURN LEFT INTO BARNSKLOOF DRIVE, DROP OFF AND PICK UP NEXT TO TOTAL GARAGE, PROCEED AND DROP OFF ALONG THE ROAD TILL STOP SIGN, THEN TURN LEFT INTO WATERSKLOOF STREET, PROCEED PASSING FOUR-WAY STOP, TURN RIGHT INTO BLOMSKLOOF STREET, DROP OFF AND PICK UP AT SPAR, PROCEED AND TURN RIGHT INTO DEVILLIERS KLOOF STREET, DROP OFF AND PICK UP TILL T-JUNCTION, TURN LEFT INTO PROTEA STREET, PROCEED AND DROP OFF/PICK UP TILL PINE STREET AND RETURN THE SAME ROUTE, TURN LEFT INTO GLENHARVIE/KLOOF PRIVATE ROAD, PROCEED PASS KLOOF MINE OFFICES, DROP OFF AND PICK UP ALONG THE ROAD, PROCEED TO THREE WAY STOP AND TURN LEFT INTO KLOOF MINE TAXI RANK, DROP OFF AND LOAD AND BACK THE SAME ROUTE.
- 7.1.1.7. BEKKERSDAL MAIN TAXI RANK KHOMO-EA-HLABA (Origin), LIBANON MINE TAXI RANK (Destination) -GPWRDMGWTS0513(1001H51001GZ00050376)FROM BEKEKRSDAL MAIN RANK, LOAD, TURN LEFT INTO KHOMO-EA-HLABA STREET, PROCEED TO R28 ROAD,TURN LEFT INTO R28, TURN RIGHT INTO VANDERBIJL STREET, TURN LEFT AND PROCEED OVER THE RAIL-WAY CROSSING, THEN TURN RIGHT AND LEFT THEN PROCEED STRAIGHT AND TURN RIGHT INTO BRIDGES STREET, PROCEED STRAIGHT TO LIBANON MINE TAXI RANK, DROP OFF AND LOAD RETURN USING SAME ROUTE BACK TO BEKKERSDAL
- 7.1.1.8. BEKKERSDAL MAIN TAXI RANK KHOMO-EA-HLABA (Origin), POORTJIE MAIN TAXI RANK (Destination) -GWRDMGWTS0539(1001H51001H000050377)FROM BEKKERSDAL KHOMO-EA-HLABA TAXI RANK, LOAD, TURN LEFT INTO KHOMO-EA-HLABA STREET, PROCEED AND TURN LEFT INTO R28, PROCEED PASS FOURWAY STOP (JHB-POTCH), PROCEED ON R28 AND ENTER POORTJIE MAIN TAXI RANK, DROP OFF AND LOAD AND BACK USING SAME ROUTE TO BEKKERSDAL VIA WESTONARIA
- 7.1.1.9. WESTONARIA MAIN TAXI RANK (DAVIES STREET) (Origin), RANDFONTEIN STATION MAIN TAXI RANK (Destination) - GPWRDMGWTS0526(1001GT1001G110050407)FROM FORBES STREET TAXI RANK, LOAD, PROCEED INTO FORBES STREET, PROCEED INTO BOTHA STREET, PROCEED UP TO EDWARDS STREET, TURN RIGHT INTO R28, PROCEED TO PEZVALLEY ROAD, DROP OFF, PROCEED TO SEGAETSHO ROAD DROP OFF, PROCEED TO NGQONYELA STREET, DROP OFF, PROCEED TO FOUR-WAY STOP, DROP OFF, PROCEED TO MAIN REEF ROAD IN RANDFONTEIN, TURN LEFT INTO TWEEDE STREET, TURN RIGHT INTO VILLAGE STREET, DROP OFF, PROCEED TO SUTHERLAND STREET, TURN LEFT INTO RANDFONTEIN STATION TAXI RANK, DROP OFF AND LOAD AND RETURN THE SAME ROUTE.
- 7.1.1.1 WESTONARIA MAIN TAXI RANK (DAVIES STREET) (Origin), LIBANON MINE TAXI RANK (Destination) -

GPWRDMGWTS0514(1000VO1001GZ00051614)FROM WESTONARIA DAVIES STREET TAXI RANK, LOAD, TURN LEFT INTO PRESIDENT STYN STREET, TURN RIGHT INTO BOTHA STREET WHICH JOINS BRIDGES STREET, THEN PROCEED STRAIGHT TO LIBANON MINE TAXI RANK. DROP OFF AND LOAD. AND RETURN THE SAME ROUTE

- 7.1.1.1 WESTONARIA MAIN TAXI RANK (DAVIES STREET) (Origin), CARLETONVILLE MAIN TAXI RANK (Destination) -GPWRDMGWTS0528(1000VO10000M10051617)FROM DAVIES STREET TAXI RANK, LOAD, PROCEED INTO ALLEN STREET, TURN RIGHT INTO BOTHA STREET, TURN LEFT INTO LIBANON GOLD MINE PRIVATE ROAD, THEN TURN RIGHT INTO N12 (JOHANNESBURG-POTCHEFSTROOM ROAD), THEN TURN RIGHT INTO R501, PROCEED PASS COROBRICK, DROP OFF, PROCEED TO EAST-DRIEFONTEIN ROAD, DROP OFF, PROCEED TO WEST-DRIEFONTEIN ROAD, DROP OFF, PROCEED TO FOUR WAY STOP, TURN INTO AGNEW STREET, PROCEED OVER RAILWAY LINE INTO AGATE STREET,PROCEED PASS ANNAN ROAD, THEN TURN INTO ONYX AVENUE, THEN TURN LEFT INTO CARLETONVILLE TAXI RANK, DROP OFF AND LOAD. AND BACK SAME ROUTE.
- 7.1.1.1 BEKKERSDAL MAIN TAXI RANK KHOMO-EA-HLABA (Origin), LEEUDOORN MINE TAXI RANK (Destination) -GPWRDMGWTS0511(1001H51001GY00051613)FROM BEKKERSDAL MAIN TAXI RANK, LOAD, TURN RIGHT INTO KHOMO-EA-HLABA STREET, PROCEED TO R28 ROAD, TURN LEFT INTO R28, THEN TURN RIGHT INTO N12, LEADING TO POTCHEFSTROOM, THEN TURN LEFT INTO A PRIVATE ROAD, DROP OFF AND LOAD, PROCEED PASS GLENHARVIE, THEN TURN RIGHT INTO A PRIVATE ROAD LEADING TO LEEUDORN MINE TAXI RANK DROP OFF AND LOAD AND RETURN THE SAME ROUTE.
- 7.1.1.1 WESTONARIA MAIN TAXI RANK (DAVIES STREET) (Origin), VENTERSPOST AND TOWNSHIP PICK UP POINT NEXT TO POST OFFICE (Destination) - GPWRDMGWTS0520(1001GU1001H100050406)FROM WESTONARIA FORBES RANK, LOAD, TURN LEFT INTO FORBES STREET, THEN LEFT INTO CONDRINGTON STREET, THEN RIGHT OVER THE RAILWAY CROSSING, PROCEED AND TURN LEFT INTO VANDERBIJL STREET, PROCEED STRAIGHT TO VENTERPOST MINE, DROP OFF AND LOAD, THEN PROCEED TO VENTERPOST TOWNSHIP, DROP OFF AND LOAD. AND RETURN THE SAME ROUTE.
- 7.1.1.1 WESTONARIA MAIN TAXI RANK (DAVIES STREET) (Origin), KLOOF MINE TAXI RANK (Destination) -GPWRDMGWTS0510(1000VO1001GX00050404)FROM WESTONARIA DAVIES STREET TAXI RANK, LOAD, TURN LEFT INTO PRESIDENT STYN STREET, TURN RIGHT INTO VAN RIEBEECK STREET, TURN RIGHT INTO JAN BLIGNAUT STREET, THEN TURN RIGHT INTO N12 LEADING TO POTCHEFSTROOM, THEN TURN LEFT INTO A PRIVATE ROAD, DROP OFF AND PICK UP, TURN LEFT INTO BURNSKLOOF DRIVE, DROP OFF NEXT TO TOTAL GARAGE, PROCEED AND TURN LEFT INTO WATERKLOOF STREET, PROCEED PASS FOURWAY STOP, TURN RIGHT INTO BLOMSKLOOF DRIVE, PROCEED AND DROP OFF AND PICK UP AT SPAR, PROCEED AND TURN RIGHT INTO DE VILLIERSKLOOF STREET, DROP OFF, PROCEED AND TURN LEFT INTO PROTEA AVENUE, DROP OFF, TURN BACK AT PINE STREET AND RETURN ALONG PROTEA AVENUE, TURN LEFT INTO GLENHARVIE ROAD, PROCEED PASS KLOOF MINE MAIN OFFICES, PROCEED AND TURN LEFT NEXT TO THE KLOOF OLD POST OFFICES, PROCEED AND TURN RIGHT INTO THE MINE MAIN GATE, PROCEED INTO THE MINE TAXI RANK, DROP OFF AND LOAD.RETURN THE SAME ROUTE
- 7.1.1.1 WESTONARIA MAIN TAXI RANK (DAVIES STREET) (Origin), LEEUDOORN MINE TAXI RANK (Destination) -GPWRDMGWTS0512(1000VO1001GY00050399)FROM WESTONARIA DAVIES STREET MAIN RANK, LOAD, TURN LEFT INTO PRESIDENT STEIN STREET, PROCEED AND TURN RIGHT INTO VAN BIEBEEK STREET, TURN RIGHT INTO JAN BLIGNAUT ROAD, PROCEED AND JOIN N12 LEADING TO POTCEFSTROOM, THEN TURN LEFT INTO A PRIVATE ROAD, DROP OFF AND LOAD, PROCEED PASS GLENHARVIE, THEN TURN RIGHT INTO A PRIVATE ROAD LEADING TO LEEUDORN MINE TAXI RANK, DROP OFF AND LOAD AND RETURN THE SAME ROUTE
- 7.1.1.1 BEKKERSDAL MAIN TAXI RANK KHOMO-EA-HLABA (Origin), WESTERN AREAS MINE MAIN TAXI RANK (Destination) - GPWRDMGWTS0538(1000VO1001GV00050401)FROM BEKKERSDAL MAIN TAXI RANK, LOAD, TURN LEFT INTO KHOMO-EA-HLABA STREET, TURN LEFT INTO R28, PROCEED PAST SIMUNYE SETTLEMENT, TURN LEFT INTO N12, THEN TURN RIGHT INTO PRIVATE ROAD LEADING TO WESTERN AREAS MINE TAXI RANK, DROP OFF AND LOAD. AND RETURN THE SAME ROUTE
- 7.1.1.1 WESTONARIA MAIN TAXI RANK (DAVIES STREET) (Origin), LENASIA & BARA STATION MAIN TAXI RANK (TRADE ROUTE MALL) (Destination) - GPWRDMGWTS0522(1000VO1001H300050403)FROM WESTONARIA DAVIES STREET RANK, LOAD, PROCEED INTO PRESIDENT STREET, PROCEED INTO VAN RIEBEECK STREET, PROCEED INTO NEPUTUNUS STREET, TURN RIGHT INTO R28, THEN LEFT INTO N12, PROCEED TO ZUURBEKOM GARAGE, DROP OFF AND LOAD, PROCEED INTO R558, LEADING TO LENASIA, PROCEED OVER THE RAILWAY CROSSING, PROCEED TO TRADE ROUTE MALL MAIN RANK, DROP OFF BACK, RETURN BACK TO N12 LEADING TO JOHANNESBURG, THEN TURN LEFT INTO OLD POTCHEFSTROOM ROAD, PROCEED TO PROTEA GARDEN MALL, DROP OFF, PROCEED TO MOROKA POLICE STATION, DROP OFF ALONG THE ROAD,

PROCEED TO PIMVILLE, DROP OFF ALONG THE ROAD, PROCEED TO BARAGWANATH TAXI RANK, DROP OFF AND LOAD.

AND RETURN THE SAME ROUTE

- 7.1.1.1 WESTONARIA MAIN TAXI RANK (EDWARD STREET) (Origin), COOKE 3 MINE TAXI RANK (Destination) -GPWRDMGWTS0527(1001GU1001HB10050405)FROM WESTONARIA EDWARD STREET MAIN TAXI RANK, LOAD, TURN RIGHT FORBES STREET, PROCEED AND TURN LEFT INTO VAN REEBIEK STREET, TURN LEFT INTO NEPTUNUS STREET, TURN RIGHT INTO R28, TURN LEFT INTO N12, PROCEED PASS SIMUNYE EXT 4, TURN LEFT INTO COOK SECTION PRIVATE RD, PROCEED ACROSS RAILWAY LINE, PROCEED AND ENTER COOK 3 MINE TAXI RANK, DROP OFF AND LOAD. RETURN THE SAME ROUTE
- 7.1.1.1 WESTONARIA MAIN TAXI RANK (DAVIES STREET) (Origin), ELISBURG MINE TAXI RANK (Destination) -GPWRDMGWTS0509(1000VO1001GW00050402)FROM WESTONARIA DAVIES STREET RANK, LOAD, PROCEED INTO PRESIDENT STREET, PROCEED INTO VAN RIEBEECK STREET, PROCEED INTO NEPTUNUS STREET, THEN TURN RIGHT INTO R28, PROCEED PASS FOUR WAY STOP, DROP OFF AND PICK UP ALONG R28, PROCEED INTO R28 ROAD LEADING TO VEREENIGING, THEN TURN RIGHT INTO A PRIVATE ROAD PASSING HILLSHAVEN, DROP OFF AND PICK UP, THEN PROCEED INTO D1520 ROAD, TURN LEFT INTO A PRIVATE ROAD LEADING TO ELISBURG MINE TAXI RANK. DROP OFF AND LOAD AND RETURN THE SAME ROUTE.
- 7.1.1.2 WESTONARIA MAIN TAXI RANK (DAVIES STREET) (Origin), POORTJIE MAIN TAXI RANK (Destination) -GPWRDMGWTS0515(1000VO1001H000050400)FROM WESTONARIA DAVIES STREET RANK, LOAD, PROCEED INTO PRESIDENT STREET, PROCEED INTO NEPTUNUS STREET, THEN TURN RIGHT INTO R28, PROCEED PASS FOUR WAY STOP, ALONG R28 DROP OFF, PROCEED TO ENGEN GARAGE DROP OFF AND PICK UP, PROCEED TO JACHFONTEIN, DROP OFF AND PICK UP, PROCEED AND TURN LEFT INTO A ROAD LEADING TO POORTJIE MAIN RANK, DROP OFF AND LOAD AND RETURN THE SAME ROUTE
- 7.1.1.2 BEKKERSDAL MAIN TAXI RANK KHOMO-EA-HLABA (Origin), RANDFONTEIN STATION MAIN TAXI RANK (Destination) - GPWRDMGWTS0525(1000141001G110050398)FROM KHOMO-EA-HLABA STREET, LOAD, TURN RIGHT INTO R28 TO RANDFONTEIN, PROCEED TO PELZVALLEY ROAD, DROP OFF AND PICK UP ALONG THE ROAD, PROCEED TO SEGAETSHO ROAD, DROP OFF AND PICK UP, PROCEED TO NGQONYELA STREET, DROP OFF AND PICK UP, PROCEED TO FOUR WAY STOP, DROP OFF, PROCEED TO RANDFONTEIN MAIN REEF ROAD, TURN LEFT INTO TWEEDE STREET, AND TURN RIGHT INTO VILLAGE STREET, DROP OFF, PROCEED TO SUTHERLAND STREET, TURN LEFT AND ENTER RANDFONTEIN STATION MAIN TAXI RANK, DROP OFF AND LOAD AND RETURN SAME ROUTE.
- 7.1.1.2 BEKKERSDAL MAIN TAXI RANK KHOMO-EA-HLABA (Origin), JOHANNESBURG WANDERES MAIN RANK (Destination) - GPWRDMGWTS0524(1000141001H600050394)FROM BEKKERSDAL TAXI RANK, LOAD, PROCEED INTO KHOMO-EA-HLABA STREET, PROCEED PASS BEKKERSDAL WEST CLINIC UNTIL STOP SIGN, TURN RIGHT INTO R28. AT THE FOUR-WAY STOP, TURN LEFT INTO N12, PROCEED PASS ZUURBEKOM GARAGE, DROP OFF AND PICK UP, PROCEED TO LENZ N12 ROBOT, DROP OFF ALONG THE ROAD, PROCEED PASS THE SOWETO TURN-OFF, PROCEED ON N12, TURN LEFT INTO M2 EAST AND THEN TURN INTO RISSIK STREET. TURN RIGHT INTO BREE STREET AND THEN TURN LEFT INTO WANDERERS STREET, PROCEED AND ENTER WANDERES TAXI RANK. DROP OFF AND LOAD AND BACK THE SAME ROUTE.
- 7.1.1.2 WESTONARIA MAIN TAXI RANK (FORGES STREET) (Origin), RANDFONTEIN STATION MAIN TAXI RANK (Destination) - GPWRDMGWTS0501(1001GT1001G110050397)FROM WESTONARIA FORBES STREET MAIN TAXI RANK, LOAD, PROCEED INTO FORBES STREET, PROCEED INTO BOTHA STREET, PROCEED TO EDWARD STREET, PROCEED INTO R28, DROP-OFF AND LOAD NEXT TO SEGAETSHO ROAD, PROCEED TO NGQONYELA STREET, DROP -OFF AND PICK UP, PROCEED TO FOUR WAYS STOP, DROP OFF, PROCEED TO RANDFONTEIN MAIN REEF ROAD AND THEN TURN LEFT INTO TWEEDE STREET, TURN RIGHT INTO VILLAGE STREET, DROP OFF, PROCEED TO SUTHERLAND STREET, TURN RIGHT INTO RANDFONTEIN STATION MAIN TAXI RANK, DROP OFF AND LOAD. RETURN THE SAME ROUTE
- 7.1.1.2 BEKKERSDAL MAIN TAXI RANK KHOMO-EA-HLABA (Origin), MACHAENENG TAXI RANK (Destination) -GPWRDMGWTS0547(1000141001H800050395)FROM BEKKERSDAL TAXI RANK, LOAD, TURN LEFT INTO KHOMO-EA-HLABA STREET, PROCEED AND TURN LEFT INTO R28 TO VEREENIGING, PROCEED AND PASS THE JHB-POTCH FOUR-WAY STOP. PROCEED ON R28 AND TURN LEFT INTO GOLDEN HIGHWAY, AND TURN RIGHT INTO EVATON. COLLECT HAWKERS FROM THE FOLLOWING ADDRESS – 293 AVENDAL RD, 276 BATES ROAD, 293 WEST ROAD, 380 AVONDAL ROAD, 277 AVONDAL RD BACK THE SAME ROUTE
- 7.1.1.2 BEKKERSDAL MAIN TAXI RANK KHOMO-EA-HLABA (Origin), CARLETONVILLE MAIN TAXI RANK (Destination) -

GPWRDMGWTS0529(10001410000M10050393)FROM BEKKERSDAL TAXI RANK ON KHOMO-EA-HLABA STREET, LOAD, TURN LEFT INTO R28, PROCEED PAST SIMUNYE SETTLEMENT UNTIL FOURWAY STOP (JOHANNESBURG-POTCHEFSTROOM). TURN RIGHT INTO N12 WEST, PROCEED AND TURN RIGHT INTO R501, PROCEED TO COROBRICK, DROP OFF, PROCEED TO EAST-DRIEFONTEIN ROAD, DROP OFF, PROCEED TO WEST-DRIEFONTEIN ROAD, DROP OFF, PROCEED TO FOURWAY STOP, TURN RIGHT INTO AGNEW ROAD, PROCEED OVER RAILWAY LINE INTO AGATE STREET, PROCEED PASS ANNAN ROAD, THEN TURN INTO ONXY AVENUE, AND THEN TURN LEFT INTO CARLETONVILLE TAXI RANK, DROP OFF AND LOAD AND BACK THE SAME ROUTE

- 7.1.1.2 BEKKERSDAL MAIN TAXI RANK KHOMO-EA-HLABA (Origin), LENASIA & BARA MAIN TAXI RANK (STATRADE ROUTE MALL) (Destination) - GPWRDMGWTS0521(1000141001H200050390)FROM BEKKERSDAL MAIN RANK, RIGHT INTO KHOMO-EA-HLABA STREET, LOAD, THEN TURN LEFT INTO R28, THEN TURN LEFT INTO N12 LEADING TO JOHANNESBURG, THEN TURN RIGHT INTO R558 LEADING TO LENASIA, THEN TURN LEFT AND PROCEED OVER THE RAILWAY CROSSING, PROCEED TO MAIN RANK TRADE ROUTE MALL, DROP OFF, THEN BACK TO N12 LEADING TO JOHANNESBURG, THEN TURN LEFT INTO OLD POTCHEFSTROOM ROAD, STRAIGHT, PASS PROTEA GARDENS MALL, DROP OFF, PROCEED TO MOROKA POLICE STATION, DROP OFF ALONG THE ROAD, PROCEED TO PIMVILLE, DROP OFF, PROCEED TO BARAGWANATH TAXI RANK, DROP OFF AND LOAD AND RETURN THE SAME ROUTE.
- 7.1.1.2 BEKKERSDAL MAIN TAXI RANK KHOMO-EA-HLABA (Origin), WESTONARIA MAIN TAXI RANK (EDWARD STREET) (Destination) - GPWRDMGWTS0505(1000141001GU00050392)FROM BEKKERSDAL MAIN TAXI RANK, LOAD, TURN RIGHT INTO KHOMO-EA-HLABA STREET, PROCEED AND TURN LEFT INTO R28, PROCEED AND TURN RIGHT INTO VAN DER BEIJL STREET. DROP OFF AND PICK UP, PROCEED TO GRINAKER, DROP OFF AND PICK UP, THEN TURN LEFT TO RAILWAY CROSSING, THEN TURN RIGHT INTO INDUSTRIAL AREA INTO DARFCALL STREET, PROCEED AND TURN LEFT INTO EDWARD AVENUE, PROCEED AND TURN RIGHT INTO THE WESTONARIA EDWARD STREET TAXI RANK. DROP OFF AND LOAD.

RETURN THE SAM EROUTE

ALTERNATIVELY: FROM R28, DROP OFF AT REAKAGA ROAD, PROCEED AND TURN BACK INTO EDWARD STREET, PROCEED ON EDWARD AND DROP OFF ALONG THE ROAD, PROCEED UNTIL YOU EBTER THE WESTONARION EDWARD STREET TAXI RANK

RETURN: TURN RIGHT INTO FORBES STREET, TURN LEFT INTO BOTHA STREET, TURN RIGHT INTO EDWARD STREET, AND PROCEED THROUGH THE SAME ROUTE TO BEKKERSDAL MAIN TAXI RANK.

- 7.1.1.2 BEKKERSDAL MAIN TAXI RANK KHOMO-EA-HLABA (Origin), WESTERN AREAS MINE MAIN TAXI RANK (Destination) - GPWRDMGWTS0517(1000141001GV00050391)FROM BEKKERSDAL MAIN RANK KHOMO-EA-HLABA STREET, LOAD,TURN LEFT INTO R28 PROCEED, PROCEED PAST SIMUNYE SETTLEMENT, PROCEED TO FOUR WAY STOP, DROP OFF AND LOAD THEN TURN LEFT INTO N12, THEN TURN RIGHT INTO A PRIVATE ROAD LEADING STRAIGHT TO WESTERN AREAS MINE TAXI RANK, DROP OFF AND LOAD AND RETURN THE SAME ROUTE
- 7.1.1.2 BEKKERSDAL MAIN TAXI RANK KHOMO-EA-HLABA (Origin), COOKE 1, 2,3 & DOORNKOP MINE TAXI RANK (Destination) - GPWRDMGWTS0530(1000141001HA10050389)FROM BEKKERSDAL MAIN RANK, LOAD, TURN LEFT INTO KHOMO-EA-HLABA STREET, TURN LEFT INTO PANYA-PANYA STREET, THEN PROCEED TOWARDS THE NORTH-WEST, EXIT INTO THE ROAD BETWEEN R28 & R559, THEN TURN RIGHT INTO COOKE 2 MINE RANK, DROP OFF AND LOAD, PROCEED TO COOKE 3 MINE RANK, DROP OFF AND LOAD,PROCEED TO COOKE 1 MINE RANK, DROP OFF AND LOAD,RETURN BACK TO R559, PROCEED AND TURN LEFT INTO R558, PROCEED AND RETURN THE SAME ROUTE TO BEKKERSDAL
- 7.1.1.3 BEKKERSDAL MAIN TAXI RANK KHOMO-EA-HLABA (Origin), ELISBURG MINE TAXI RANK (Destination) -GPWRDMGWTS0537(1000141001GW00050386)FROM BEKKERSDAL MAIN RANK, LOAD, TURN LEFT INTO KHOMO-EA-HLABA STREET, PROCEED AND TURN LEFT INTO R28,TURN RIGHT INTO N12, PROCEED STRAIGHT UNTIL TURNING RIGHT INTO ROAD PASSING HILLSHAVEN, TURN LEFT INTO ROAD LEADING TO ELISBURG MINE TAXI RANK, DROP OFF AND LOAD AND RETURN BACK TO BEKKERSDAL PASS WESTONARIA
- 7.1.1.3 BEKKERSDAL MAIN TAXI RANK KHOMO-EA-HLABA (Origin), LERATON HOSPITAL TAXI RANK (Destination) -GPWRDMGWTS0531(1000141001H910050388)FROM BEKKERSDAL MAIN RANK, LOAD, TURN LEFT INTO KHOMO-EA-HLABA STREET, TURN LEFT INTO PANYA-PANYA STREET, PROCEED TO THE NORTH WEST EXIT, TURN RIGHT INTO THE ROAD BETWEEN R28 & R558, THEN STRAIGHT AND TURN LEFT INTO R559. THEN STRAIGHT AND PASS A FOURWAY STOP, AND LEFT INTO LERATONG HOSPITAL MAIN TAXI RANK, DROP OFF AND LOAD. AND RETURN SAME ROUTE

- 7.1.1.3 BEKKERSDAL MAIN TAXI RANK KHOMO-EA-HLABA (Origin), VENTERSPOST AND TOWNSHIP PICK UP POINT NEXT TO POST OFFICE (Destination) - GPWRDMGWTS0532(1000141001H100050387)FROM BEKKERSDAL MAIN RANK, LOAD, TURN LEFT INTO KHOMO-EA-HLABA STREET, PROCEED STRAIGHT AND PASS THE R28, TURN RIGHT INTO A ROAD LEADING TO VENTERSPOST, PROCEED AND DROP OFF AT STOP SIGN, TURN RIGHT INTO VENTERSPOST PRIVATE ROAD, PROCEED AND ENTER VENTERSPOST TOWNSHIP TEMPORARY TAXI RANK NEXT TO POST OFFICE, DROP OFF AND LOAD. RETURN BACK THE SAME ROUTE
- 7.1.1.3 BEKKERSDAL MAIN TAXI RANK KHOMO-EA-HLABA (Origin), KLOOF MINE TAXI RANK (Destination) -GWRDMGWTS0536(1000141001GX00050384)FROM BEKKERSDAL MAIN RANK, LOAD, TURN LEFT INTO KHOMO-EA-HLABA STREET, PROCEED AND TURN LEFT INTO R28, TURN RIGHT INTO N12, THEN TURN LEFT INTO ROAD PASSING GLENHARVIE, THEN TURN LEFT INTO PRIVATE ROAD LEADING STRAIGHT TO KLOOF MINE TAXI RANK, DROP OFF AND LOAD AND RETURN BACK SAME ROUTE
- 7.1.1.3 BEKKERSDAL MAIN TAXI RANK KHOMO-EA-HLABA (Origin), CARLETONVILLE MAIN TAXI RANK (Destination) -GPWRDMGWTS0535(10001410000M10050385)FROM BEKKERSDAL MAIN RANK, LOAD, TURN LEFT INTO KHOMO-EA-HLABA STREET, PROCEED AND TURN LEFT INTO R28, PROCEED TILL FOUR-WAY STOP (JHB-POTCH), TURN RIGHT INTO N12 WEST, PROCEED AND TURN RIGHT INTO R501, PROCEED UNTIL FOUR-WAY STOP, TURN RIGHT INTO ADNEW STREET, PROCEED OVER RAILWAY LINE INTO AGATE STREET, PROCEED ACROSS ANNAN ROAD, PROCEED INTO ONXY AVENUE, THEN TURN LEFT INTO CARLETONVILLE TAXI RANK, DROP OFF AND LOAD AND BACK THE SAME ROUTE

SERVICES

5) 1 x 13 (Seating)

3) 2433 MOSIDI STREET, BEKKERSAL, BEKKERSDAL, 1779 GREATER WESTONARIA TRANSPORT

Gazette Number: WR30 (18 Apr 2012)

1) AOGPGP0110119 2) S D GAREGAE 5409215328087 6

not available New OL

6)

7.1.) Proposed List of Routes

- 7.1.1.) Minibus taxi-type service
- 7.1.1.1. BEKKERSDAL MAIN TAXI RANK KHOMO-EA-HLABA (Origin), KLOOF MINE TAXI RANK (Destination) -GWRDMGWTS0536(1000141001GX00050384)FROM BEKKERSDAL MAIN RANK, LOAD, TURN LEFT INTO KHOMO-EA-HLABA STREET, PROCEED AND TURN LEFT INTO R28, TURN RIGHT INTO N12, THEN TURN LEFT INTO ROAD PASSING GLENHARVIE, THEN TURN LEFT INTO PRIVATE ROAD LEADING STRAIGHT TO KLOOF MINE TAXI RANK, DROP OFF AND LOAD AND RETURN BACK SAME ROUTE
- 7.1.1.2. BEKKERSDAL MAIN TAXI RANK KHOMO-EA-HLABA (Origin), CARLETONVILLE MAIN TAXI RANK (Destination) -GPWRDMGWTS0535(10001410000M10050385)FROM BEKKERSDAL MAIN RANK, LOAD, TURN LEFT INTO KHOMO-EA-HLABA STREET, PROCEED AND TURN LEFT INTO R28, PROCEED TILL FOUR-WAY STOP (JHB-POTCH), TURN RIGHT INTO N12 WEST, PROCEED AND TURN RIGHT INTO R501, PROCEED UNTIL FOUR-WAY STOP, TURN RIGHT INTO ADNEW STREET, PROCEED OVER RAILWAY LINE INTO AGATE STREET, PROCEED ACROSS ANNAN ROAD, PROCEED INTO ONXY AVENUE, THEN TURN LEFT INTO CARLETONVILLE TAXI RANK, DROP OFF AND LOAD AND BACK THE SAME ROUTE
- 7.1.1.3. BEKKERSDAL MAIN TAXI RANK KHOMO-EA-HLABA (Origin), LERATON HOSPITAL TAXI RANK (Destination) -GPWRDMGWTS0531(1000141001H910050388)FROM BEKKERSDAL MAIN RANK, LOAD, TURN LEFT INTO KHOMO-EA-HLABA STREET, TURN LEFT INTO PANYA-PANYA STREET, PROCEED TO THE NORTH WEST EXIT, TURN RIGHT INTO THE ROAD BETWEEN R28 & R558, THEN STRAIGHT AND TURN LEFT INTO R559. THEN STRAIGHT AND PASS A FOURWAY STOP, AND LEFT INTO LERATONG HOSPITAL MAIN TAXI RANK, DROP OFF AND LOAD. AND RETURN SAME ROUTE
- 7.1.1.4. BEKKERSDAL MAIN TAXI RANK KHOMO-EA-HLABA (Origin), ELISBURG MINE TAXI RANK (Destination) -GPWRDMGWTS0537(1000141001GW00050386)FROM BEKKERSDAL MAIN RANK, LOAD, TURN LEFT INTO KHOMO-EA-HLABA STREET, PROCEED AND TURN LEFT INTO R28,TURN RIGHT INTO N12, PROCEED STRAIGHT UNTIL TURNING RIGHT INTO ROAD PASSING HILLSHAVEN, TURN LEFT INTO ROAD LEADING TO ELISBURG MINE TAXI RANK, DROP OFF AND LOAD AND RETURN BACK TO BEKKERSDAL PASS WESTONARIA

- 7.1.1.5. BEKKERSDAL MAIN TAXI RANK KHOMO-EA-HLABA (Origin), VENTERSPOST AND TOWNSHIP PICK UP POINT NEXT TO POST OFFICE (Destination) - GPWRDMGWTS0532(1000141001H100050387)FROM BEKKERSDAL MAIN RANK, LOAD, TURN LEFT INTO KHOMO-EA-HLABA STREET, PROCEED STRAIGHT AND PASS THE R28, TURN RIGHT INTO A ROAD LEADING TO VENTERSPOST, PROCEED AND DROP OFF AT STOP SIGN, TURN RIGHT INTO VENTERSPOST PRIVATE ROAD, PROCEED AND ENTER VENTERSPOST TOWNSHIP TEMPORARY TAXI RANK NEXT TO POST OFFICE, DROP OFF AND LOAD. RETURN BACK THE SAME ROUTE
- 7.1.1.6. BEKKERSDAL MAIN TAXI RANK KHOMO-EA-HLABA (Origin), COOKE 1, 2,3 & DOORNKOP MINE TAXI RANK (Destination) - GPWRDMGWTS0530(1000141001HA10050389)FROM BEKKERSDAL MAIN RANK, LOAD, TURN LEFT INTO KHOMO-EA-HLABA STREET, TURN LEFT INTO PANYA-PANYA STREET, THEN PROCEED TOWARDS THE NORTH-WEST, EXIT INTO THE ROAD BETWEEN R28 & R559, THEN TURN RIGHT INTO COOKE 2 MINE RANK, DROP OFF AND LOAD, PROCEED TO COOKE 3 MINE RANK, DROP OFF AND LOAD,PROCEED TO COOKE 1 MINE RANK, DROP OFF AND LOAD,RETURN BACK TO R559, PROCEED AND TURN LEFT INTO R558, PROCEED AND RETURN THE SAME ROUTE TO BEKKERSDAL
- 7.1.1.7. BEKKERSDAL MAIN TAXI RANK KHOMO-EA-HLABA (Origin), LENASIA & BARA MAIN TAXI RANK (STATRADE ROUTE MALL) (Destination) - GPWRDMGWTS0521(1000141001H200050390)FROM BEKKERSDAL MAIN RANK, RIGHT INTO KHOMO-EA-HLABA STREET, LOAD, THEN TURN LEFT INTO R28, THEN TURN LEFT INTO N12 LEADING TO JOHANNESBURG, THEN TURN RIGHT INTO R558 LEADING TO LENASIA, THEN TURN LEFT AND PROCEED OVER THE RAILWAY CROSSING, PROCEED TO MAIN RANK TRADE ROUTE MALL, DROP OFF, THEN BACK TO N12 LEADING TO JOHANNESBURG, THEN TURN LEFT INTO OLD POTCHEFSTROOM ROAD, STRAIGHT, PASS PROTEA GARDENS MALL, DROP OFF, PROCEED TO MOROKA POLICE STATION, DROP OFF ALONG THE ROAD, PROCEED TO PIMVILLE, DROP OFF, PROCEED TO BARAGWANATH TAXI RANK, DROP OFF AND LOAD AND RETURN THE SAME ROUTE.
- 7.1.1.8. BEKKERSDAL MAIN TAXI RANK KHOMO-EA-HLABA (Origin), WESTERN AREAS MINE MAIN TAXI RANK (Destination) - GPWRDMGWTS0517(1000141001GV00050391)FROM BEKKERSDAL MAIN RANK KHOMO-EA-HLABA STREET, LOAD, TURN LEFT INTO R28 PROCEED, PROCEED PAST SIMUNYE SETTLEMENT, PROCEED TO FOUR WAY STOP, DROP OFF AND LOAD THEN TURN LEFT INTO N12, THEN TURN RIGHT INTO A PRIVATE ROAD LEADING STRAIGHT TO WESTERN AREAS MINE TAXI RANK, DROP OFF AND LOAD AND RETURN THE SAME ROUTE
- 7.1.1.9. BEKKERSDAL MAIN TAXI RANK KHOMO-EA-HLABA (Origin), WESTONARIA MAIN TAXI RANK (EDWARD STREET) (Destination) - GPWRDMGWTS0505(1000141001GU00050392)FROM BEKKERSDAL MAIN TAXI RANK, LOAD, TURN RIGHT INTO KHOMO-EA-HLABA STREET, PROCEED AND TURN LEFT INTO R28, PROCEED AND TURN RIGHT INTO VAN DER BEIJL STREET. DROP OFF AND PICK UP, PROCEED TO GRINAKER, DROP OFF AND PICK UP, THEN TURN LEFT TO RAILWAY CROSSING, THEN TURN RIGHT INTO INDUSTRIAL AREA INTO DARFCALL STREET, PROCEED AND TURN LEFT INTO EDWARD AVENUE, PROCEED AND TURN RIGHT INTO THE WESTONARIA EDWARD STREET TAXI RANK. DROP OFF AND LOAD.

RETURN THE SAM EROUTE

ALTERNATIVELY: FROM R28, DROP OFF AT REAKAGA ROAD, PROCEED AND TURN BACK INTO EDWARD STREET, PROCEED ON EDWARD AND DROP OFF ALONG THE ROAD, PROCEED UNTIL YOU EBTER THE WESTONARION EDWARD STREET TAXI RANK

RETURN: TURN RIGHT INTO FORBES STREET, TURN LEFT INTO BOTHA STREET, TURN RIGHT INTO EDWARD STREET, AND PROCEED THROUGH THE SAME ROUTE TO BEKKERSDAL MAIN TAXI RANK.

- 7.1.1.1 BEKKERSDAL MAIN TAXI RANK KHOMO-EA-HLABA (Origin), CARLETONVILLE MAIN TAXI RANK (Destination) -GPWRDMGWTS0529(10001410000M10050393)FROM BEKKERSDAL TAXI RANK ON KHOMO-EA-HLABA STREET, LOAD, TURN LEFT INTO R28, PROCEED PAST SIMUNYE SETTLEMENT UNTIL FOURWAY STOP (JOHANNESBURG-POTCHEFSTROOM). TURN RIGHT INTO N12 WEST, PROCEED AND TURN RIGHT INTO R501, PROCEED TO COROBRICK, DROP OFF, PROCEED TO EAST-DRIEFONTEIN ROAD, DROP OFF, PROCEED TO WEST-DRIEFONTEIN ROAD, DROP OFF, PROCEED TO FOURWAY STOP, TURN RIGHT INTO AGNEW ROAD, PROCEED OVER RAILWAY LINE INTO AGATE STREET, PROCEED PASS ANNAN ROAD, THEN TURN INTO ONXY AVENUE, AND THEN TURN LEFT INTO CARLETONVILLE TAXI RANK, DROP OFF AND LOAD AND BACK THE SAME ROUTE
- 7.1.1.1 BEKKERSDAL MAIN TAXI RANK KHOMO-EA-HLABA (Origin), JOHANNESBURG WANDERES MAIN RANK (Destination) - GPWRDMGWTS0524(1000141001H600050394)FROM BEKKERSDAL TAXI RANK, LOAD, PROCEED INTO KHOMO-EA-HLABA STREET, PROCEED PASS BEKKERSDAL WEST CLINIC UNTIL STOP SIGN, TURN RIGHT INTO R28. AT THE FOUR-WAY STOP, TURN LEFT INTO N12, PROCEED PASS ZUURBEKOM GARAGE, DROP OFF AND PICK UP, PROCEED TO LENZ N12 ROBOT, DROP OFF ALONG THE ROAD, PROCEED PASS THE SOWETO TURN-OFF, PROCEED ON N12, TURN LEFT INTO M2 EAST AND THEN TURN INTO RISSIK STREET. TURN RIGHT

INTO BREE STREET AND THEN TURN LEFT INTO WANDERERS STREET, PROCEED AND ENTER WANDERES TAXI RANK. DROP OFF AND LOAD AND BACK THE SAME ROUTE.

- 7.1.1.1 BEKKERSDAL MAIN TAXI RANK KHOMO-EA-HLABA (Origin), MACHAENENG TAXI RANK (Destination) -GPWRDMGWTS0547(1000141001H800050395)FROM BEKKERSDAL TAXI RANK, LOAD, TURN LEFT INTO KHOMO-EA-HLABA STREET, PROCEED AND TURN LEFT INTO R28 TO VEREENIGING, PROCEED AND PASS THE JHB-POTCH FOUR-WAY STOP. PROCEED ON R28 AND TURN LEFT INTO GOLDEN HIGHWAY, AND TURN RIGHT INTO EVATON. COLLECT HAWKERS FROM THE FOLLOWING ADDRESS – 293 AVENDAL RD, 276 BATES ROAD, 293 WEST ROAD, 380 AVONDAL ROAD, 277 AVONDAL RD BACK THE SAME ROUTE
- 7.1.1.1 WESTONARIA MAIN TAXI RANK (FORGES STREET) (Origin), RANDFONTEIN STATION MAIN TAXI RANK (Destination) - GPWRDMGWTS0501(1001GT1001G110050397)FROM WESTONARIA FORBES STREET MAIN TAXI RANK, LOAD, PROCEED INTO FORBES STREET, PROCEED INTO BOTHA STREET, PROCEED TO EDWARD STREET, PROCEED INTO R28, DROP-OFF AND LOAD NEXT TO SEGAETSHO ROAD, PROCEED TO NGQONYELA STREET, DROP -OFF AND PICK UP, PROCEED TO FOUR WAYS STOP, DROP OFF, PROCEED TO RANDFONTEIN MAIN REEF ROAD AND THEN TURN LEFT INTO TWEEDE STREET, TURN RIGHT INTO VILLAGE STREET, DROP OFF, PROCEED TO SUTHERLAND STREET, TURN RIGHT INTO RANDFONTEIN STATION MAIN TAXI RANK, DROP OFF AND LOAD. RETURN THE SAME ROUTE
- 7.1.1.1 BEKKERSDAL MAIN TAXI RANK KHOMO-EA-HLABA (Origin), RANDFONTEIN STATION MAIN TAXI RANK (Destination) - GPWRDMGWTS0525(1000141001G110050398)FROM KHOMO-EA-HLABA STREET, LOAD, TURN RIGHT INTO R28 TO RANDFONTEIN, PROCEED TO PELZVALLEY ROAD, DROP OFF AND PICK UP ALONG THE ROAD, PROCEED TO SEGAETSHO ROAD, DROP OFF AND PICK UP, PROCEED TO NGQONYELA STREET, DROP OFF AND PICK UP, PROCEED TO FOUR WAY STOP, DROP OFF, PROCEED TO RANDFONTEIN MAIN REEF ROAD, TURN LEFT INTO TWEEDE STREET, AND TURN RIGHT INTO VILLAGE STREET, DROP OFF, PROCEED TO SUTHERLAND STREET, TURN LEFT AND ENTER RANDFONTEIN STATION MAIN TAXI RANK, DROP OFF AND LOAD AND RETURN SAME ROUTE.
- 7.1.1.1 WESTONARIA MAIN TAXI RANK (DAVIES STREET) (Origin), LEEUDOORN MINE TAXI RANK (Destination) -GPWRDMGWTS0512(1000VO1001GY00050399)FROM WESTONARIA DAVIES STREET MAIN RANK, LOAD, TURN LEFT INTO PRESIDENT STEIN STREET, PROCEED AND TURN RIGHT INTO VAN BIEBEEK STREET, TURN RIGHT INTO JAN BLIGNAUT ROAD, PROCEED AND JOIN N12 LEADING TO POTCEFSTROOM, THEN TURN LEFT INTO A PRIVATE ROAD, DROP OFF AND LOAD, PROCEED PASS GLENHARVIE, THEN TURN RIGHT INTO A PRIVATE ROAD LEADING TO LEEUDORN MINE TAXI RANK, DROP OFF AND LOAD AND RETURN THE SAME ROUTE
- 7.1.1.1 WESTONARIA MAIN TAXI RANK (DAVIES STREET) (Origin), POORTJIE MAIN TAXI RANK (Destination) -GPWRDMGWTS0515(1000VO1001H000050400)FROM WESTONARIA DAVIES STREET RANK, LOAD, PROCEED INTO PRESIDENT STREET, PROCEED INTO NEPTUNUS STREET, THEN TURN RIGHT INTO R28, PROCEED PASS FOUR WAY STOP, ALONG R28 DROP OFF, PROCEED TO ENGEN GARAGE DROP OFF AND PICK UP, PROCEED TO JACHFONTEIN, DROP OFF AND PICK UP, PROCEED AND TURN LEFT INTO A ROAD LEADING TO POORTJIE MAIN RANK, DROP OFF AND LOAD AND RETURN THE SAME ROUTE
- 7.1.1.1 BEKKERSDAL MAIN TAXI RANK KHOMO-EA-HLABA (Origin), WESTERN AREAS MINE MAIN TAXI RANK (Destination) - GPWRDMGWTS0538(1000VO1001GV00050401)FROM BEKKERSDAL MAIN TAXI RANK, LOAD, TURN LEFT INTO KHOMO-EA-HLABA STREET, TURN LEFT INTO R28, PROCEED PAST SIMUNYE SETTLEMENT, TURN LEFT INTO N12, THEN TURN RIGHT INTO PRIVATE ROAD LEADING TO WESTERN AREAS MINE TAXI RANK, DROP OFF AND LOAD. AND RETURN THE SAME ROUTE
- 7.1.1.1 WESTONARIA MAIN TAXI RANK (EDWARD STREET) (Origin), COOKE 3 MINE TAXI RANK (Destination) -GPWRDMGWTS0527(1001GU1001HB10050405)FROM WESTONARIA EDWARD STREET MAIN TAXI RANK, LOAD, TURN RIGHT FORBES STREET, PROCEED AND TURN LEFT INTO VAN REEBIEK STREET, TURN LEFT INTO NEPTUNUS STREET, TURN RIGHT INTO R28, TURN LEFT INTO N12, PROCEED PASS SIMUNYE EXT 4, TURN LEFT INTO COOK SECTION PRIVATE RD, PROCEED ACROSS RAILWAY LINE, PROCEED AND ENTER COOK 3 MINE TAXI RANK, DROP OFF AND LOAD. RETURN THE SAME ROUTE
- 7.1.1.1 WESTONARIA MAIN TAXI RANK (DAVIES STREET) (Origin), LENASIA & BARA STATION MAIN TAXI RANK (TRADE ROUTE MALL) (Destination) - GPWRDMGWTS0522(1000VO1001H300050403)FROM WESTONARIA DAVIES STREET RANK, LOAD, PROCEED INTO PRESIDENT STREET, PROCEED INTO VAN RIEBEECK STREET, PROCEED INTO NEPUTUNUS STREET, TURN RIGHT INTO R28, THEN LEFT INTO N12, PROCEED TO ZUURBEKOM GARAGE, DROP OFF AND LOAD, PROCEED INTO R558, LEADING TO LENASIA, PROCEED OVER 12

THE RAILWAY CROSSING, PROCEED TO TRADE ROUTE MALL MAIN RANK, DROP OFF BACK, RETURN BACK TO N12 LEADING TO JOHANNESBURG, THEN TURN LEFT INTO OLD POTCHEFSTROOM ROAD, PROCEED TO PROTEA GARDEN MALL, DROP OFF, PROCEED TO MOROKA POLICE STATION, DROP OFF ALONG THE ROAD, PROCEED TO PIMVILLE, DROP OFF ALONG THE ROAD, PROCEED TO BARAGWANATH TAXI RANK, DROP OFF AND LOAD.

AND RETURN THE SAME ROUTE

- 7.1.1.2 WESTONARIA MAIN TAXI RANK (DAVIES STREET) (Origin), KLOOF MINE TAXI RANK (Destination) -GPWRDMGWTS0510(1000VO1001GX00050404)FROM WESTONARIA DAVIES STREET TAXI RANK, LOAD, TURN LEFT INTO PRESIDENT STYN STREET, TURN RIGHT INTO VAN RIEBEECK STREET, TURN RIGHT INTO JAN BLIGNAUT STREET, THEN TURN RIGHT INTO N12 LEADING TO POTCHEFSTROOM, THEN TURN LEFT INTO A PRIVATE ROAD, DROP OFF AND PICK UP, TURN LEFT INTO BURNSKLOOF DRIVE, DROP OFF NEXT TO TOTAL GARAGE, PROCEED AND TURN LEFT INTO WATERKLOOF STREET, PROCEED PASS FOURWAY STOP, TURN RIGHT INTO BLOMSKLOOF DRIVE, PROCEED AND DROP OFF AND PICK UP AT SPAR, PROCEED AND TURN RIGHT INTO BULIERSKLOOF STREET, DROP OFF, PROCEED AND TURN LEFT INTO PROTEA AVENUE, DROP OFF, TURN BACK AT PINE STREET AND RETURN ALONG PROTEA AVENUE, TURN LEFT INTO GLENHARVIE ROAD, PROCEED PASS KLOOF MINE MAIN OFFICES, PROCEED AND TURN LEFT NEXT TO THE KLOOF OLD POST OFFICES, PROCEED AND TURN RIGHT INTO THE MINE MAIN GATE, PROCEED INTO THE MINE TAXI RANK, DROP OFF AND LOAD.RETURN THE SAME ROUTE
- 7.1.1.2 WESTONARIA MAIN TAXI RANK (DAVIES STREET) (Origin), ELISBURG MINE TAXI RANK (Destination) -GPWRDMGWTS0509(1000VO1001GW00050402)FROM WESTONARIA DAVIES STREET RANK, LOAD, PROCEED INTO PRESIDENT STREET, PROCEED INTO VAN RIEBEECK STREET, PROCEED INTO NEPTUNUS STREET, THEN TURN RIGHT INTO R28, PROCEED PASS FOUR WAY STOP, DROP OFF AND PICK UP ALONG R28, PROCEED INTO R28 ROAD LEADING TO VEREENIGING, THEN TURN RIGHT INTO A PRIVATE ROAD PASSING HILLSHAVEN, DROP OFF AND PICK UP, THEN PROCEED INTO D1520 ROAD, TURN LEFT INTO A PRIVATE ROAD LEADING TO ELISBURG MINE TAXI RANK. DROP OFF AND LOAD AND RETURN THE SAME ROUTE.
- 7.1.1.2 WESTONARIA MAIN TAXI RANK (DAVIES STREET) (Origin), VENTERSPOST AND TOWNSHIP PICK UP POINT NEXT TO POST OFFICE (Destination) - GPWRDMGWTS0520(1001GU1001H100050406)FROM WESTONARIA FORBES RANK, LOAD, TURN LEFT INTO FORBES STREET, THEN LEFT INTO CONDRINGTON STREET, THEN RIGHT OVER THE RAILWAY CROSSING, PROCEED AND TURN LEFT INTO VANDERBIJL STREET, PROCEED STRAIGHT TO VENTERPOST MINE, DROP OFF AND LOAD, THEN PROCEED TO VENTERPOST TOWNSHIP, DROP OFF AND LOAD. AND RETURN THE SAME ROUTE.
- 7.1.1.2 WESTONARIA MAIN TAXI RANK (DAVIES STREET) (Origin), RANDFONTEIN STATION MAIN TAXI RANK (Destination) - GPWRDMGWTS0526(1001GT1001G110050407)FROM FORBES STREET TAXI RANK, LOAD, PROCEED INTO FORBES STREET, PROCEED INTO BOTHA STREET, PROCEED UP TO EDWARDS STREET, TURN RIGHT INTO R28, PROCEED TO PEZVALLEY ROAD, DROP OFF, PROCEED TO SEGAETSHO ROAD DROP OFF, PROCEED TO NGQONYELA STREET, DROP OFF, PROCEED TO FOUR-WAY STOP, DROP OFF, PROCEED TO MAIN REEF ROAD IN RANDFONTEIN, TURN LEFT INTO TWEEDE STREET, TURN RIGHT INTO VILLAGE STREET, DROP OFF, PROCEED TO SUTHERLAND STREET, TURN LEFT INTO RANDFONTEIN STATION TAXI RANK, DROP OFF AND LOAD AND RETURN THE SAME ROUTE.
- 7.1.1.2 BEKKERSDAL MAIN TAXI RANK KHOMO-EA-HLABA (Origin), LEEUDOORN MINE TAXI RANK (Destination) -GPWRDMGWTS0511(1001H51001GY00051613)FROM BEKKERSDAL MAIN TAXI RANK, LOAD, TURN RIGHT INTO KHOMO-EA-HLABA STREET, PROCEED TO R28 ROAD, TURN LEFT INTO R28, THEN TURN RIGHT INTO N12, LEADING TO POTCHEFSTROOM, THEN TURN LEFT INTO A PRIVATE ROAD, DROP OFF AND LOAD, PROCEED PASS GLENHARVIE, THEN TURN RIGHT INTO A PRIVATE ROAD LEADING TO LEEUDORN MINE TAXI RANK DROP OFF AND LOAD AND RETURN THE SAME ROUTE.
- 7.1.1.2 WESTONARIA MAIN TAXI RANK (DAVIES STREET) (Origin), LIBANON MINE TAXI RANK (Destination) -GPWRDMGWTS0514(1000VO1001GZ00051614)FROM WESTONARIA DAVIES STREET TAXI RANK, LOAD, TURN LEFT INTO PRESIDENT STYN STREET, TURN RIGHT INTO BOTHA STREET WHICH JOINS BRIDGES STREET, THEN PROCEED STRAIGHT TO LIBANON MINE TAXI RANK. DROP OFF AND LOAD. AND RETURN THE SAME ROUTE
- 7.1.1.2 WESTONARIA MAIN TAXI RANK (DAVIES STREET) (Origin), CARLETONVILLE MAIN TAXI RANK (Destination) -GPWRDMGWTS0528(1000VO10000M10051617)FROM DAVIES STREET TAXI RANK, LOAD, PROCEED INTO ALLEN STREET, TURN RIGHT INTO BOTHA STREET, TURN LEFT INTO LIBANON GOLD MINE PRIVATE ROAD, THEN TURN RIGHT INTO N12 (JOHANNESBURG-POTCHEFSTROOM ROAD), THEN TURN RIGHT INTO R501, PROCEED PASS COROBRICK, DROP OFF, PROCEED TO EAST-DRIEFONTEIN ROAD, DROP OFF, PROCEED TO WEST-DRIEFONTEIN ROAD, DROP OFF, PROCEED TO FOUR WAY STOP, TURN INTO AGNEW STREET, PROCEED OVER RAILWAY LINE INTO AGATE STREET,PROCEED PASS ANNAN ROAD, THEN TURN INTO ONYX AVENUE, THEN TURN LEFT INTO CARLETONVILLE TAXI RANK, DROP OFF AND LOAD.

AND BACK SAME ROUTE.

- 7.1.1.2 BEKKERSDAL MAIN TAXI RANK KHOMO-EA-HLABA (Origin), POORTJIE MAIN TAXI RANK (Destination) -GWRDMGWTS0539(1001H51001H000050377)FROM BEKKERSDAL KHOMO-EA-HLABA TAXI RANK, LOAD, TURN LEFT INTO KHOMO-EA-HLABA STREET, PROCEED AND TURN LEFT INTO R28, PROCEED PASS FOURWAY STOP (JHB-POTCH), PROCEED ON R28 AND ENTER POORTJIE MAIN TAXI RANK, DROP OFF AND LOAD AND BACK USING SAME ROUTE TO BEKKERSDAL VIA WESTONARIA
- 7.1.1.2 BEKKERSDAL MAIN TAXI RANK KHOMO-EA-HLABA (Origin), LIBANON MINE TAXI RANK (Destination) -GPWRDMGWTS0513(1001H51001GZ00050376)FROM BEKEKRSDAL MAIN RANK, LOAD, TURN LEFT INTO KHOMO-EA-HLABA STREET, PROCEED TO R28 ROAD,TURN LEFT INTO R28, TURN RIGHT INTO VANDERBIJL STREET, TURN LEFT AND PROCEED OVER THE RAIL-WAY CROSSING,THEN TURN RIGHT AND LEFT THEN PROCEED STRAIGHT AND TURN RIGHT INTO BRIDGES STREET, PROCEED STRAIGHT TO LIBANON MINE TAXI RANK, DROP OFF AND LOAD RETURN USING SAME ROUTE BACK TO BEKKERSDAL
- 7.1.1.2 BEKKERSDAL MAIN TAXI RANK KHOMO-EA-HLABA (Origin), KLOOF MINE TAXI RANK (Destination) -GPWRDMGWTS0519(1001H51001GX00050378)FROM BEKKERSDAL MAIN RANK INTO KHOMO-EA-HLABA STREET, LOAD, TURN LEFT INTO R28, PROCEED PAST SIMUNYE SETTLEMENT INTO FOURWAY STOP, THEN TURN RIGHT INTO N12, PROCEED TILL PROTEA, DROP OFF AND LOAD ALONG THE ROAD, PROCEED TILL LIBANON PRIVATE ROAD, DROP OFF AND PICK UP ALONG THE ROAD, PROCEED AND TURN LEFT INTO GLENHARVIE PRIVATE ROAD, PROCEED AND TURN LEFT INTO BARNSKLOOF DRIVE, DROP OFF AND PICK UP NEXT TO TOTAL GARAGE, PROCEED AND DROP OFF ALONG THE ROAD TILL STOP SIGN, THEN TURN LEFT INTO WATERSKLOOF STREET, PROCEED PASSING FOUR-WAY STOP, TURN RIGHT INTO BLOMSKLOOF STREET, DROP OFF AND PICK UP AT SPAR, PROCEED AND TURN RIGHT INTO DEVILLIERS KLOOF STREET, DROP OFF AND PICK UP TILL T-JUNCTION, TURN LEFT INTO PROTEA STREET, PROCEED AND DROP OFF/PICK UP TILL PINE STREET AND RETURN THE SAME ROUTE, TURN LEFT INTO GLENHARVIE/KLOOF PRIVATE ROAD, PROCEED PASS KLOOF MINE OFFICES, DROP OFF AND PICK UP ALONG THE ROAD, PROCEED TO THREE WAY STOP AND TURN LEFT INTO KLOOF MINE TAXI RANK, DROP OFF AND LOAD AND BACK THE SAME ROUTE.
- 7.1.1.3 BEKKERSDAL MAIN TAXI RANK KHOMO-EA-HLABA (Origin), ELISBURG MINE TAXI RANK (Destination) -GPWRDMGWTS0518(1000141001GW00050379)FROM BEKKERSDAL MAIN RANK INTO KHOMO-EA-HLABA STREET, LOAD; PROCEED TO R28 ROAD, TURN LEFT INTO R28, THEN PROCEED STRAIGHT AND CROSS THE FOUR WAY STOP, DROP OFF AND PICK UP, THEN TURN RIGHT INTO A ROAD WHICH PASSES HILLSHAVEN, THEN TURN LEFT INTO A ROAD LEADING TOWARD THE MINE AND TURN LEFT INTO A PRIVATE MINE ROAD LEADING TO ELISBURG MINE RANK AND RETURN THE SAME ROUTE
- 7.1.1.3 BEKKERSDAL MAIN TAXI RANK KHOMO-EA-HLABA (Origin), POORTJIE MAIN TAXI RANK (Destination) -GPWRDMGWTS0516(1000141001H000050380)FROM BEKKERSDAL MAIN RANK KHOMO-EA-HLABA STREET, LOAD, TURN LEFT INTO R28, PROCEED PAST SIMUNYE SETTLEMENT, PROCEED PASS FOUR WAY STOP, PROCEED ALONG R28 TO ENGEN GARAGE, DROP OFF AND PICK UP, THEN PROCEED STRAIGHT ALONG A ROAD LEADING TO VEREENIGING THEN TURN LEFT INTO A ROAD LEADING TO POORTJIE TAXI RANK, DROP OFF AND LOAD AND RETURN THE SAME ROUTE.
- 7.1.1.3 WESTONARIA MAIN TAXI RANK (DAVIES STREET) (Origin), WESTERN AREAS MINE MAIN TAXI RANK (Destination) - GPWRDMGWTS0508(1000141001GV00050381)FROM WESTONARIA DAVIES STREET RANK, LOAD, PROCEED INTO PRESIDENT STREET, PROCEED INTO VAN RIEBECK STREET, PROCEED INTO NEPTUNUS STREET, THEN TURN RIGHT INTO R28, PROCEED AND TURN LEFT INTO N12, THEN TURN RIGHT INTO A PRIVATE ROAD LEADING STRAIGHT TO WESTERN AREAS MINE TAXI RANK, DROP OFF AND LOAD AND RETURN THE SAME ROUTE.
- 7.1.1.3 BEKKERSDAL MAIN TAXI RANK KHOMO-EA-HLABA (Origin), LEEUDOORN MINE TAXI RANK (Destination) -GPWRDMGWTS0533(1000141001GY00050382)FROM BEKKERSDAL MAIN RANK, LOAD, TURN LEFT INTO KHOMO-EA-HLABA STREET, PROCEED AND TURN LEFT INTO R28, THEN TURN RIGHT INTO N12, TURN LEFT INTO PRIVATE ROAD PASSING GLENHARVIE, THEN TURN RIGHT INTO LEEUDORN MINE TAXI RANK, DROP OFF AND LOAD. AND RETURN SAME ROUTE
- 7.1.1.3 BEKKERSDAL MAIN TAXI RANK KHOMO-EA-HLABA (Origin), LIBANON MINE TAXI RANK (Destination) -GPWRDMGWTS0534(1000141001GZ00050383)FROM BEKEKRSDAL MAIN RANK, LOAD, TURN LEFT INTO KHOMO-EA-HLABA STREET, PROCEED AND TURN LEFT INTO R28, TURN RIGHT INTO VANDERBIJL STREET,

TURN LEFT AND PROCEED OVER RAILWAY LINE, TURN RIGHT INTO BRIDGES STREET, THEN PROCEED STRAIGHT TO LIBANON MINE TAXI RANK, DROP OFF AND LOAD RETURN USING SAME ROUTE BACK TO BEKKERSDAL

1) AOGPGP0110434 2) K MNYAMANA 5601055872089 6	3) 3034 MATHIBE STREET, BEKKERSDAL, WESTONARIA, 1779 GREATER WESTONARIA TRANSPORT SERVICES	
4) not available New OL	5) 1 x 14 (Seating)	
6)	Gazette Number: WR30 (18 Apr 2012)	
7.1.) Proposed List of Routes7.1.1.) Minibus taxi-type service		
7.1.1.1. BEKKERSDAL MAIN TAXI RANK KHOMO-EA-HLABA (Origin), LIBANON MINE TAXI RANK (Destination) -		

- 7.1.1.1. BEKKERSDAL MAIN TAXI RANK KHOMO-EA-HLABA (Origin), LIBANON MINE TAXI RANK (Destination) -GPWRDMGWTS0534(1000141001GZ00050383)FROM BEKEKRSDAL MAIN RANK, LOAD, TURN LEFT INTO KHOMO-EA-HLABA STREET, PROCEED AND TURN LEFT INTO R28, TURN RIGHT INTO VANDERBIJL STREET, TURN LEFT AND PROCEED OVER RAILWAY LINE, TURN RIGHT INTO BRIDGES STREET, THEN PROCEED STRAIGHT TO LIBANON MINE TAXI RANK, DROP OFF AND LOAD RETURN USING SAME ROUTE BACK TO BEKKERSDAL
- 7.1.1.2. BEKKERSDAL MAIN TAXI RANK KHOMO-EA-HLABA (Origin), LEEUDOORN MINE TAXI RANK (Destination) -GPWRDMGWTS0533(1000141001GY00050382)FROM BEKKERSDAL MAIN RANK, LOAD, TURN LEFT INTO KHOMO-EA-HLABA STREET, PROCEED AND TURN LEFT INTO R28, THEN TURN RIGHT INTO N12, TURN LEFT INTO PRIVATE ROAD PASSING GLENHARVIE, THEN TURN RIGHT INTO LEEUDORN MINE TAXI RANK, DROP OFF AND LOAD. AND RETURN SAME ROUTE
- 7.1.1.3. WESTONARIA MAIN TAXI RANK (DAVIES STREET) (Origin), WESTERN AREAS MINE MAIN TAXI RANK (Destination) - GPWRDMGWTS0508(1000141001GV00050381)FROM WESTONARIA DAVIES STREET RANK, LOAD, PROCEED INTO PRESIDENT STREET, PROCEED INTO VAN RIEBECK STREET, PROCEED INTO NEPTUNUS STREET, THEN TURN RIGHT INTO R28, PROCEED AND TURN LEFT INTO N12, THEN TURN RIGHT INTO A PRIVATE ROAD LEADING STRAIGHT TO WESTERN AREAS MINE TAXI RANK, DROP OFF AND LOAD AND RETURN THE SAME ROUTE.
- 7.1.1.4. BEKKERSDAL MAIN TAXI RANK KHOMO-EA-HLABA (Origin), POORTJIE MAIN TAXI RANK (Destination) -GPWRDMGWTS0516(1000141001H000050380)FROM BEKKERSDAL MAIN RANK KHOMO-EA-HLABA STREET, LOAD, TURN LEFT INTO R28, PROCEED PAST SIMUNYE SETTLEMENT, PROCEED PASS FOUR WAY STOP, PROCEED ALONG R28 TO ENGEN GARAGE, DROP OFF AND PICK UP, THEN PROCEED STRAIGHT ALONG A ROAD LEADING TO VEREENIGING THEN TURN LEFT INTO A ROAD LEADING TO POORTJIE TAXI RANK, DROP OFF AND LOAD AND RETURN THE SAME ROUTE.
- 7.1.1.5. BEKKERSDAL MAIN TAXI RANK KHOMO-EA-HLABA (Origin), ELISBURG MINE TAXI RANK (Destination) -GPWRDMGWTS0518(1000141001GW00050379)FROM BEKKERSDAL MAIN RANK INTO KHOMO-EA-HLABA STREET, LOAD; PROCEED TO R28 ROAD, TURN LEFT INTO R28, THEN PROCEED STRAIGHT AND CROSS THE FOUR WAY STOP, DROP OFF AND PICK UP, THEN TURN RIGHT INTO A ROAD WHICH PASSES HILLSHAVEN, THEN TURN LEFT INTO A ROAD LEADING TOWARD THE MINE AND TURN LEFT INTO A PRIVATE MINE ROAD LEADING TO ELISBURG MINE RANK AND RETURN THE SAME ROUTE
- 7.1.1.6. BEKKERSDAL MAIN TAXI RANK KHOMO-EA-HLABA (Origin), POORTJIE MAIN TAXI RANK (Destination) -GWRDMGWTS0539(1001H51001H000050377)FROM BEKKERSDAL KHOMO-EA-HLABA TAXI RANK, LOAD, TURN LEFT INTO KHOMO-EA-HLABA STREET, PROCEED AND TURN LEFT INTO R28, PROCEED PASS FOURWAY STOP (JHB-POTCH), PROCEED ON R28 AND ENTER POORTJIE MAIN TAXI RANK, DROP OFF AND LOAD AND BACK USING SAME ROUTE TO BEKKERSDAL VIA WESTONARIA
- 7.1.1.7. BEKKERSDAL MAIN TAXI RANK KHOMO-EA-HLABA (Origin), KLOOF MINE TAXI RANK (Destination) -GPWRDMGWTS0519(1001H51001GX00050378)FROM BEKKERSDAL MAIN RANK INTO KHOMO-EA-HLABA STREET, LOAD, TURN LEFT INTO R28, PROCEED PAST SIMUNYE SETTLEMENT INTO FOURWAY STOP, THEN TURN RIGHT INTO N12, PROCEED TILL PROTEA, DROP OFF AND LOAD ALONG THE ROAD, PROCEED TILL LIBANON PRIVATE ROAD, DROP OFF AND PICK UP ALONG THE ROAD, PROCEED AND TURN LEFT INTO GLENHARVIE PRIVATE ROAD, PROCEED AND TURN LEFT INTO BARNSKLOOF DRIVE, DROP OFF AND PICK UP NEXT TO TOTAL GARAGE, PROCEED AND DROP OFF ALONG THE ROAD TILL STOP SIGN, THEN TURN LEFT

INTO WATERSKLOOF STREET, PROCEED PASSING FOUR-WAY STOP, TURN RIGHT INTO BLOMSKLOOF STREET, DROP OFF AND PICK UP AT SPAR, PROCEED AND TURN RIGHT INTO DEVILLIERS KLOOF STREET, DROP OFF AND PICK UP TILL T-JUNCTION, TURN LEFT INTO PROTEA STREET, PROCEED AND DROP OFF/PICK UP TILL PINE STREET AND RETURN THE SAME ROUTE, TURN LEFT INTO GLENHARVIE/KLOOF PRIVATE ROAD, PROCEED PASS KLOOF MINE OFFICES, DROP OFF AND PICK UP ALONG THE ROAD, PROCEED TO THREE WAY STOP AND TURN LEFT INTO KLOOF MINE TAXI RANK, DROP OFF AND LOAD AND BACK THE SAME ROUTE.

- 7.1.1.8. WESTONARIA MAIN TAXI RANK (DAVIES STREET) (Origin), CARLETONVILLE MAIN TAXI RANK (Destination) -GPWRDMGWTS0528(1000VO10000M10051617)FROM DAVIES STREET TAXI RANK, LOAD, PROCEED INTO ALLEN STREET, TURN RIGHT INTO BOTHA STREET, TURN LEFT INTO LIBANON GOLD MINE PRIVATE ROAD, THEN TURN RIGHT INTO N12 (JOHANNESBURG-POTCHEFSTROOM ROAD), THEN TURN RIGHT INTO R501, PROCEED PASS COROBRICK, DROP OFF, PROCEED TO EAST-DRIEFONTEIN ROAD, DROP OFF, PROCEED TO WEST-DRIEFONTEIN ROAD, DROP OFF, PROCEED TO FOUR WAY STOP, TURN INTO AGNEW STREET, PROCEED OVER RAILWAY LINE INTO AGATE STREET,PROCEED PASS ANNAN ROAD, THEN TURN INTO ONYX AVENUE, THEN TURN LEFT INTO CARLETONVILLE TAXI RANK, DROP OFF AND LOAD. AND BACK SAME ROUTE.
- 7.1.1.9. WESTONARIA MAIN TAXI RANK (DAVIES STREET) (Origin), LIBANON MINE TAXI RANK (Destination) -GPWRDMGWTS0514(1000VO1001GZ00051614)FROM WESTONARIA DAVIES STREET TAXI RANK, LOAD, TURN LEFT INTO PRESIDENT STYN STREET, TURN RIGHT INTO BOTHA STREET WHICH JOINS BRIDGES STREET, THEN PROCEED STRAIGHT TO LIBANON MINE TAXI RANK. DROP OFF AND LOAD. AND RETURN THE SAME ROUTE
- 7.1.1.1 BEKKERSDAL MAIN TAXI RANK KHOMO-EA-HLABA (Origin), LEEUDOORN MINE TAXI RANK (Destination) -GPWRDMGWTS0511(1001H51001GY00051613)FROM BEKKERSDAL MAIN TAXI RANK, LOAD, TURN RIGHT INTO KHOMO-EA-HLABA STREET, PROCEED TO R28 ROAD, TURN LEFT INTO R28, THEN TURN RIGHT INTO N12, LEADING TO POTCHEFSTROOM, THEN TURN LEFT INTO A PRIVATE ROAD, DROP OFF AND LOAD, PROCEED PASS GLENHARVIE, THEN TURN RIGHT INTO A PRIVATE ROAD LEADING TO LEEUDORN MINE TAXI RANK DROP OFF AND LOAD AND RETURN THE SAME ROUTE.
- 7.1.1.1 WESTONARIA MAIN TAXI RANK (DAVIES STREET) (Origin), RANDFONTEIN STATION MAIN TAXI RANK (Destination) - GPWRDMGWTS0526(1001GT1001G110050407)FROM FORBES STREET TAXI RANK, LOAD, PROCEED INTO FORBES STREET, PROCEED INTO BOTHA STREET, PROCEED UP TO EDWARDS STREET, TURN RIGHT INTO R28, PROCEED TO PEZVALLEY ROAD, DROP OFF, PROCEED TO SEGAETSHO ROAD DROP OFF, PROCEED TO NGQONYELA STREET, DROP OFF, PROCEED TO FOUR-WAY STOP, DROP OFF, PROCEED TO MAIN REEF ROAD IN RANDFONTEIN, TURN LEFT INTO TWEEDE STREET, TURN RIGHT INTO VILLAGE STREET, DROP OFF, PROCEED TO SUTHERLAND STREET, TURN LEFT INTO RANDFONTEIN STATION TAXI RANK, DROP OFF AND LOAD AND RETURN THE SAME ROUTE.
- 7.1.1.1 WESTONARIA MAIN TAXI RANK (DAVIES STREET) (Origin), VENTERSPOST AND TOWNSHIP PICK UP POINT NEXT TO POST OFFICE (Destination) - GPWRDMGWTS0520(1001GU1001H100050406)FROM WESTONARIA FORBES RANK, LOAD, TURN LEFT INTO FORBES STREET, THEN LEFT INTO CONDRINGTON STREET, THEN RIGHT OVER THE RAILWAY CROSSING, PROCEED AND TURN LEFT INTO VANDERBIJL STREET, PROCEED STRAIGHT TO VENTERPOST MINE, DROP OFF AND LOAD, THEN PROCEED TO VENTERPOST TOWNSHIP, DROP OFF AND LOAD. AND RETURN THE SAME ROUTE.
- 7.1.1.1 WESTONARIA MAIN TAXI RANK (DAVIES STREET) (Origin), KLOOF MINE TAXI RANK (Destination) -GPWRDMGWTS0510(1000VO1001GX00050404)FROM WESTONARIA DAVIES STREET TAXI RANK, LOAD, TURN LEFT INTO PRESIDENT STYN STREET, TURN RIGHT INTO VAN RIEBEECK STREET, TURN RIGHT INTO JAN BLIGNAUT STREET, THEN TURN RIGHT INTO N12 LEADING TO POTCHEFSTROOM, THEN TURN LEFT INTO A PRIVATE ROAD, DROP OFF AND PICK UP, TURN LEFT INTO BURNSKLOOF DRIVE, DROP OFF NEXT TO TOTAL GARAGE, PROCEED AND TURN LEFT INTO WATERKLOOF STREET, PROCEED PASS FOURWAY STOP, TURN RIGHT INTO BLOMSKLOOF DRIVE, PROCEED AND DROP OFF AND PICK UP AT SPAR, PROCEED AND TURN RIGHT INTO BLOMSKLOOF STREET, DROP OFF, PROCEED AND TURN LEFT INTO PROTEA AVENUE, DROP OFF, TURN BACK AT PINE STREET AND RETURN ALONG PROTEA AVENUE, TURN LEFT INTO GLENHARVIE ROAD, PROCEED PASS KLOOF MINE MAIN OFFICES, PROCEED AND TURN LEFT NO THE KLOOF OLD POST OFFICES, PROCEED AND TURN RIGHT INTO THE MINE MAIN GATE, PROCEED INTO THE MINE TAXI RANK, DROP OFF AND LOAD.RETURN THE SAME ROUTE
- 7.1.1.1 WESTONARIA MAIN TAXI RANK (DAVIES STREET) (Origin), LENASIA & BARA STATION MAIN TAXI RANK (TRADE ROUTE MALL) (Destination) - GPWRDMGWTS0522(1000VO1001H300050403)FROM WESTONARIA DAVIES STREET RANK, LOAD, PROCEED INTO PRESIDENT STREET, PROCEED INTO VAN RIEBEECK STREET, PROCEED INTO NEPUTUNUS STREET, TURN RIGHT INTO R28, THEN LEFT INTO N12, PROCEED TO ZUURBEKOM GARAGE, DROP OFF AND LOAD, PROCEED INTO R558, LEADING TO LENASIA, PROCEED OVER 16

THE RAILWAY CROSSING, PROCEED TO TRADE ROUTE MALL MAIN RANK, DROP OFF BACK, RETURN BACK TO N12 LEADING TO JOHANNESBURG, THEN TURN LEFT INTO OLD POTCHEFSTROOM ROAD, PROCEED TO PROTEA GARDEN MALL, DROP OFF, PROCEED TO MOROKA POLICE STATION, DROP OFF ALONG THE ROAD, PROCEED TO PIMVILLE, DROP OFF ALONG THE ROAD, PROCEED TO BARAGWANATH TAXI RANK, DROP OFF AND LOAD.

AND RETURN THE SAME ROUTE

- 7.1.1.1 WESTONARIA MAIN TAXI RANK (EDWARD STREET) (Origin), COOKE 3 MINE TAXI RANK (Destination) -GPWRDMGWTS0527(1001GU1001HB10050405)FROM WESTONARIA EDWARD STREET MAIN TAXI RANK, LOAD, TURN RIGHT FORBES STREET, PROCEED AND TURN LEFT INTO VAN REEBIEK STREET, TURN LEFT INTO NEPTUNUS STREET, TURN RIGHT INTO R28, TURN LEFT INTO N12, PROCEED PASS SIMUNYE EXT 4, TURN LEFT INTO COOK SECTION PRIVATE RD, PROCEED ACROSS RAILWAY LINE, PROCEED AND ENTER COOK 3 MINE TAXI RANK, DROP OFF AND LOAD. RETURN THE SAME ROUTE
- 7.1.1.1 BEKKERSDAL MAIN TAXI RANK KHOMO-EA-HLABA (Origin), WESTERN AREAS MINE MAIN TAXI RANK (Destination) - GPWRDMGWTS0538(1000VO1001GV00050401)FROM BEKKERSDAL MAIN TAXI RANK, LOAD, TURN LEFT INTO KHOMO-EA-HLABA STREET, TURN LEFT INTO R28, PROCEED PAST SIMUNYE SETTLEMENT, TURN LEFT INTO N12, THEN TURN RIGHT INTO PRIVATE ROAD LEADING TO WESTERN AREAS MINE TAXI RANK, DROP OFF AND LOAD. AND RETURN THE SAME ROUTE
- 7.1.1.1 WESTONARIA MAIN TAXI RANK (DAVIES STREET) (Origin), ELISBURG MINE TAXI RANK (Destination) -GPWRDMGWTS0509(1000VO1001GW00050402)FROM WESTONARIA DAVIES STREET RANK, LOAD, PROCEED INTO PRESIDENT STREET, PROCEED INTO VAN RIEBEECK STREET, PROCEED INTO NEPTUNUS STREET, THEN TURN RIGHT INTO R28, PROCEED PASS FOUR WAY STOP, DROP OFF AND PICK UP ALONG R28, PROCEED INTO R28 ROAD LEADING TO VEREENIGING, THEN TURN RIGHT INTO A PRIVATE ROAD PASSING HILLSHAVEN, DROP OFF AND PICK UP, THEN PROCEED INTO D1520 ROAD, TURN LEFT INTO A PRIVATE ROAD LEADING TO ELISBURG MINE TAXI RANK. DROP OFF AND LOAD AND RETURN THE SAME ROUTE.
- 7.1.1.1 WESTONARIA MAIN TAXI RANK (DAVIES STREET) (Origin), LEEUDOORN MINE TAXI RANK (Destination) -GPWRDMGWTS0512(1000VO1001GY00050399)FROM WESTONARIA DAVIES STREET MAIN RANK, LOAD, TURN LEFT INTO PRESIDENT STEIN STREET, PROCEED AND TURN RIGHT INTO VAN BIEBEEK STREET, TURN RIGHT INTO JAN BLIGNAUT ROAD, PROCEED AND JOIN N12 LEADING TO POTCEFSTROOM, THEN TURN LEFT INTO A PRIVATE ROAD, DROP OFF AND LOAD, PROCEED PASS GLENHARVIE, THEN TURN RIGHT INTO A PRIVATE ROAD LEADING TO LEEUDORN MINE TAXI RANK, DROP OFF AND LOAD AND RETURN THE SAME ROUTE
- 7.1.1.1 WESTONARIA MAIN TAXI RANK (DAVIES STREET) (Origin), POORTJIE MAIN TAXI RANK (Destination) -GPWRDMGWTS0515(1000VO1001H000050400)FROM WESTONARIA DAVIES STREET RANK, LOAD, PROCEED INTO PRESIDENT STREET, PROCEED INTO NEPTUNUS STREET, THEN TURN RIGHT INTO R28, PROCEED PASS FOUR WAY STOP, ALONG R28 DROP OFF, PROCEED TO ENGEN GARAGE DROP OFF AND PICK UP, PROCEED TO JACHFONTEIN, DROP OFF AND PICK UP, PROCEED AND TURN LEFT INTO A ROAD LEADING TO POORTJIE MAIN RANK, DROP OFF AND LOAD AND RETURN THE SAME ROUTE
- 7.1.1.2 WESTONARIA MAIN TAXI RANK (FORGES STREET) (Origin), RANDFONTEIN STATION MAIN TAXI RANK (Destination) - GPWRDMGWTS0501(1001GT1001G110050397)FROM WESTONARIA FORBES STREET MAIN TAXI RANK, LOAD, PROCEED INTO FORBES STREET, PROCEED INTO BOTHA STREET, PROCEED TO EDWARD STREET, PROCEED INTO R28, DROP-OFF AND LOAD NEXT TO SEGAETSHO ROAD, PROCEED TO NGQONYELA STREET, DROP -OFF AND PICK UP, PROCEED TO FOUR WAYS STOP, DROP OFF, PROCEED TO RANDFONTEIN MAIN REEF ROAD AND THEN TURN LEFT INTO TWEEDE STREET, TURN RIGHT INTO VILLAGE STREET, DROP OFF, PROCEED TO SUTHERLAND STREET, TURN RIGHT INTO RANDFONTEIN STATION MAIN TAXI RANK, DROP OFF AND LOAD. RETURN THE SAME ROUTE
- 7.1.1.2 BEKKERSDAL MAIN TAXI RANK KHOMO-EA-HLABA (Origin), RANDFONTEIN STATION MAIN TAXI RANK (Destination) - GPWRDMGWTS0525(1000141001G110050398)FROM KHOMO-EA-HLABA STREET, LOAD, TURN RIGHT INTO R28 TO RANDFONTEIN, PROCEED TO PELZVALLEY ROAD, DROP OFF AND PICK UP ALONG THE ROAD, PROCEED TO SEGAETSHO ROAD, DROP OFF AND PICK UP, PROCEED TO NGQONYELA STREET, DROP OFF AND PICK UP, PROCEED TO FOUR WAY STOP, DROP OFF, PROCEED TO RANDFONTEIN MAIN REEF ROAD, TURN LEFT INTO TWEEDE STREET, AND TURN RIGHT INTO VILLAGE STREET, DROP OFF, PROCEED TO SUTHERLAND STREET, TURN LEFT AND ENTER RANDFONTEIN STATION MAIN TAXI RANK, DROP OFF AND LOAD AND RETURN SAME ROUTE.

- 7.1.1.2 BEKKERSDAL MAIN TAXI RANK KHOMO-EA-HLABA (Origin), JOHANNESBURG WANDERES MAIN RANK (Destination) - GPWRDMGWTS0524(1000141001H600050394)FROM BEKKERSDAL TAXI RANK, LOAD, PROCEED INTO KHOMO-EA-HLABA STREET, PROCEED PASS BEKKERSDAL WEST CLINIC UNTIL STOP SIGN, TURN RIGHT INTO R28. AT THE FOUR-WAY STOP, TURN LEFT INTO N12, PROCEED PASS ZUURBEKOM GARAGE, DROP OFF AND PICK UP, PROCEED TO LENZ N12 ROBOT, DROP OFF ALONG THE ROAD, PROCEED PASS THE SOWETO TURN-OFF, PROCEED ON N12, TURN LEFT INTO M2 EAST AND THEN TURN INTO RISSIK STREET. TURN RIGHT INTO BREE STREET AND THEN TURN LEFT INTO WANDERERS STREET, PROCEED AND ENTER WANDERES TAXI RANK. DROP OFF AND LOAD AND BACK THE SAME ROUTE.
- 7.1.1.2 BEKKERSDAL MAIN TAXI RANK KHOMO-EA-HLABA (Origin), MACHAENENG TAXI RANK (Destination) -GPWRDMGWTS0547(1000141001H800050395)FROM BEKKERSDAL TAXI RANK, LOAD, TURN LEFT INTO KHOMO-EA-HLABA STREET, PROCEED AND TURN LEFT INTO R28 TO VEREENIGING, PROCEED AND PASS THE JHB-POTCH FOUR-WAY STOP. PROCEED ON R28 AND TURN LEFT INTO GOLDEN HIGHWAY, AND TURN RIGHT INTO EVATON. COLLECT HAWKERS FROM THE FOLLOWING ADDRESS – 293 AVENDAL RD, 276 BATES ROAD, 293 WEST ROAD, 380 AVONDAL ROAD, 277 AVONDAL RD BACK THE SAME ROUTE
- 7.1.1.2 BEKKERSDAL MAIN TAXI RANK KHOMO-EA-HLABA (Origin), CARLETONVILLE MAIN TAXI RANK (Destination) -GPWRDMGWTS0529(10001410000M10050393)FROM BEKKERSDAL TAXI RANK ON KHOMO-EA-HLABA STREET, LOAD, TURN LEFT INTO R28, PROCEED PAST SIMUNYE SETTLEMENT UNTIL FOURWAY STOP (JOHANNESBURG-POTCHEFSTROOM). TURN RIGHT INTO N12 WEST, PROCEED AND TURN RIGHT INTO R501, PROCEED TO COROBRICK, DROP OFF, PROCEED TO EAST-DRIEFONTEIN ROAD, DROP OFF, PROCEED TO WEST-DRIEFONTEIN ROAD, DROP OFF, PROCEED TO FOURWAY STOP, TURN RIGHT INTO AGNEW ROAD, PROCEED OVER RAILWAY LINE INTO AGATE STREET, PROCEED PASS ANNAN ROAD, THEN TURN INTO ONXY AVENUE, AND THEN TURN LEFT INTO CARLETONVILLE TAXI RANK, DROP OFF AND LOAD AND BACK THE SAME ROUTE
- 7.1.1.2 BEKKERSDAL MAIN TAXI RANK KHOMO-EA-HLABA (Origin), WESTONARIA MAIN TAXI RANK (EDWARD STREET) (Destination) - GPWRDMGWTS0505(1000141001GU00050392)FROM BEKKERSDAL MAIN TAXI RANK, LOAD, TURN RIGHT INTO KHOMO-EA-HLABA STREET, PROCEED AND TURN LEFT INTO R28, PROCEED AND TURN RIGHT INTO VAN DER BEIJL STREET. DROP OFF AND PICK UP, PROCEED TO GRINAKER, DROP OFF AND PICK UP, THEN TURN LEFT TO RAILWAY CROSSING, THEN TURN RIGHT INTO INDUSTRIAL AREA INTO DARFCALL STREET, PROCEED AND TURN LEFT INTO EDWARD AVENUE, PROCEED AND TURN RIGHT INTO THE WESTONARIA EDWARD STREET TAXI RANK. DROP OFF AND LOAD.

RETURN THE SAM EROUTE

ALTERNATIVELY: FROM R28, DROP OFF AT REAKAGA ROAD, PROCEED AND TURN BACK INTO EDWARD STREET, PROCEED ON EDWARD AND DROP OFF ALONG THE ROAD, PROCEED UNTIL YOU EBTER THE WESTONARION EDWARD STREET TAXI RANK

RETURN: TURN RIGHT INTO FORBES STREET, TURN LEFT INTO BOTHA STREET, TURN RIGHT INTO EDWARD STREET, AND PROCEED THROUGH THE SAME ROUTE TO BEKKERSDAL MAIN TAXI RANK.

- 7.1.1.2 BEKKERSDAL MAIN TAXI RANK KHOMO-EA-HLABA (Origin), WESTERN AREAS MINE MAIN TAXI RANK (Destination) - GPWRDMGWTS0517(1000141001GV00050391)FROM BEKKERSDAL MAIN RANK KHOMO-EA-HLABA STREET, LOAD, TURN LEFT INTO R28 PROCEED, PROCEED PAST SIMUNYE SETTLEMENT, PROCEED TO FOUR WAY STOP, DROP OFF AND LOAD THEN TURN LEFT INTO N12, THEN TURN RIGHT INTO A PRIVATE ROAD LEADING STRAIGHT TO WESTERN AREAS MINE TAXI RANK, DROP OFF AND LOAD AND RETURN THE SAME ROUTE
- 7.1.1.2 BEKKERSDAL MAIN TAXI RANK KHOMO-EA-HLABA (Origin), LENASIA & BARA MAIN TAXI RANK (STATRADE ROUTE MALL) (Destination) - GPWRDMGWTS0521(1000141001H200050390)FROM BEKKERSDAL MAIN RANK, RIGHT INTO KHOMO-EA-HLABA STREET, LOAD, THEN TURN LEFT INTO R28, THEN TURN LEFT INTO N12 LEADING TO JOHANNESBURG, THEN TURN RIGHT INTO R558 LEADING TO LENASIA, THEN TURN LEFT AND PROCEED OVER THE RAILWAY CROSSING, PROCEED TO MAIN RANK TRADE ROUTE MALL, DROP OFF, THEN BACK TO N12 LEADING TO JOHANNESBURG, THEN TURN LEFT INTO OLD POTCHEFSTROOM ROAD, STRAIGHT, PASS PROTEA GARDENS MALL, DROP OFF, PROCEED TO MOROKA POLICE STATION, DROP OFF ALONG THE ROAD, PROCEED TO PIMVILLE, DROP OFF, PROCEED TO BARAGWANATH TAXI RANK, DROP OFF AND LOAD AND RETURN THE SAME ROUTE.
- 7.1.1.2 BEKKERSDAL MAIN TAXI RANK KHOMO-EA-HLABA (Origin), COOKE 1, 2,3 & DOORNKOP MINE TAXI RANK (Destination) - GPWRDMGWTS0530(1000141001HA10050389)FROM BEKKERSDAL MAIN RANK, LOAD, TURN LEFT INTO KHOMO-EA-HLABA STREET, TURN LEFT INTO PANYA-PANYA STREET, THEN PROCEED TOWARDS THE NORTH-WEST, EXIT INTO THE ROAD BETWEEN R28 & R559, THEN TURN RIGHT INTO COOKE 2 MINE RANK, DROP OFF AND LOAD, PROCEED TO COOKE 3 MINE RANK, DROP OFF AND LOAD,PROCEED TO COOKE 1 MINE 18

RANK, DROP OFF AND LOAD, RETURN BACK TO R559, PROCEED AND TURN LEFT INTO R558, PROCEED AND RETURN THE SAME ROUTE TO BEKKERSDAL

- 7.1.1.2 BEKKERSDAL MAIN TAXI RANK KHOMO-EA-HLABA (Origin), ELISBURG MINE TAXI RANK (Destination) -GPWRDMGWTS0537(1000141001GW00050386)FROM BEKKERSDAL MAIN RANK, LOAD, TURN LEFT INTO KHOMO-EA-HLABA STREET, PROCEED AND TURN LEFT INTO R28,TURN RIGHT INTO N12, PROCEED STRAIGHT UNTIL TURNING RIGHT INTO ROAD PASSING HILLSHAVEN, TURN LEFT INTO ROAD LEADING TO ELISBURG MINE TAXI RANK, DROP OFF AND LOAD AND RETURN BACK TO BEKKERSDAL PASS WESTONARIA
- 7.1.1.3 BEKKERSDAL MAIN TAXI RANK KHOMO-EA-HLABA (Origin), LERATON HOSPITAL TAXI RANK (Destination) -GPWRDMGWTS0531(1000141001H910050388)FROM BEKKERSDAL MAIN RANK, LOAD, TURN LEFT INTO KHOMO-EA-HLABA STREET, TURN LEFT INTO PANYA-PANYA STREET, PROCEED TO THE NORTH WEST EXIT, TURN RIGHT INTO THE ROAD BETWEEN R28 & R558, THEN STRAIGHT AND TURN LEFT INTO R559. THEN STRAIGHT AND PASS A FOURWAY STOP, AND LEFT INTO LERATONG HOSPITAL MAIN TAXI RANK, DROP OFF AND LOAD.

AND RETURN SAME ROUTE

- 7.1.1.3 BEKKERSDAL MAIN TAXI RANK KHOMO-EA-HLABA (Origin), VENTERSPOST AND TOWNSHIP PICK UP POINT NEXT TO POST OFFICE (Destination) - GPWRDMGWTS0532(1000141001H100050387)FROM BEKKERSDAL MAIN RANK, LOAD, TURN LEFT INTO KHOMO-EA-HLABA STREET, PROCEED STRAIGHT AND PASS THE R28, TURN RIGHT INTO A ROAD LEADING TO VENTERSPOST, PROCEED AND DROP OFF AT STOP SIGN, TURN RIGHT INTO VENTERSPOST PRIVATE ROAD, PROCEED AND ENTER VENTERSPOST TOWNSHIP TEMPORARY TAXI RANK NEXT TO POST OFFICE, DROP OFF AND LOAD. RETURN BACK THE SAME ROUTE
- 7.1.1.3 BEKKERSDAL MAIN TAXI RANK KHOMO-EA-HLABA (Origin), KLOOF MINE TAXI RANK (Destination) -GWRDMGWTS0536(1000141001GX00050384)FROM BEKKERSDAL MAIN RANK, LOAD, TURN LEFT INTO KHOMO-EA-HLABA STREET, PROCEED AND TURN LEFT INTO R28, TURN RIGHT INTO N12, THEN TURN LEFT INTO ROAD PASSING GLENHARVIE, THEN TURN LEFT INTO PRIVATE ROAD LEADING STRAIGHT TO KLOOF MINE TAXI RANK, DROP OFF AND LOAD AND RETURN BACK SAME ROUTE
- 7.1.1.3 BEKKERSDAL MAIN TAXI RANK KHOMO-EA-HLABA (Origin), LIBANON MINE TAXI RANK (Destination) -GPWRDMGWTS0513(1001H51001GZ00050376)FROM BEKEKRSDAL MAIN RANK, LOAD, TURN LEFT INTO KHOMO-EA-HLABA STREET, PROCEED TO R28 ROAD,TURN LEFT INTO R28, TURN RIGHT INTO VANDERBIJL STREET, TURN LEFT AND PROCEED OVER THE RAIL-WAY CROSSING,THEN TURN RIGHT AND LEFT THEN PROCEED STRAIGHT AND TURN RIGHT INTO BRIDGES STREET, PROCEED STRAIGHT TO LIBANON MINE TAXI RANK, DROP OFF AND LOAD RETURN USING SAME ROUTE BACK TO BEKKERSDAL

7.1.1.3 BEKKERSDAL MAIN TAXI RANK KHOMO-EA-HLABA (Origin), CARLETONVILLE MAIN TAXI RANK (Destination) -GPWRDMGWTS0535(10001410000M10050385)FROM BEKKERSDAL MAIN RANK, LOAD, TURN LEFT INTO KHOMO-EA-HLABA STREET, PROCEED AND TURN LEFT INTO R28, PROCEED TILL FOUR-WAY STOP (JHB-POTCH), TURN RIGHT INTO N12 WEST, PROCEED AND TURN RIGHT INTO R501, PROCEED UNTIL

KHOMO-EA-HLABA STREET, PROCEED AND TURN LEFT INTO R28, PROCEED TILL FOUR-WAY STOP (JHB-POTCH), TURN RIGHT INTO N12 WEST, PROCEED AND TURN RIGHT INTO R501, PROCEED UNTIL FOUR-WAY STOP, TURN RIGHT INTO ADNEW STREET, PROCEED OVER RAILWAY LINE INTO AGATE STREET, PROCEED ACROSS ANNAN ROAD, PROCEED INTO ONXY AVENUE, THEN TURN LEFT INTO CARLETONVILLE TAXI RANK, DROP OFF AND LOAD AND BACK THE SAME ROUTE

1) AOGPGP0110439 2) MA MITHANI 4805055930083
43) 140 KHOMO - EA - HLABA STR, BEKKERSDAL,
WESTONARIA, 1779 GREATER WESTONARIA
TRANSPORT SERVICES4) not availableNew OL5) 1 x 13 (Seating)6)Gazette Number:WR30 (18 Apr 2012)

7.1.) Proposed List of Routes

7.1.1.) Minibus taxi-type service

7.1.1.1. BEKKERSDAL MAIN TAXI RANK KHOMO-EA-HLABA (Origin), LIBANON MINE TAXI RANK (Destination) -GPWRDMGWTS0534(1000141001GZ00050383)FROM BEKEKRSDAL MAIN RANK, LOAD, TURN LEFT INTO KHOMO-EA-HLABA STREET, PROCEED AND TURN LEFT INTO R28, TURN RIGHT INTO VANDERBIJL STREET, TURN LEFT AND PROCEED OVER RAILWAY LINE, TURN RIGHT INTO BRIDGES STREET, THEN PROCEED STRAIGHT TO LIBANON MINE TAXI RANK, DROP OFF AND LOAD RETURN USING SAME ROUTE BACK TO BEKKERSDAL

- 7.1.1.2. BEKKERSDAL MAIN TAXI RANK KHOMO-EA-HLABA (Origin), KLOOF MINE TAXI RANK (Destination) -GWRDMGWTS0536(1000141001GX00050384)FROM BEKKERSDAL MAIN RANK, LOAD, TURN LEFT INTO KHOMO-EA-HLABA STREET, PROCEED AND TURN LEFT INTO R28, TURN RIGHT INTO N12, THEN TURN LEFT INTO ROAD PASSING GLENHARVIE, THEN TURN LEFT INTO PRIVATE ROAD LEADING STRAIGHT TO KLOOF MINE TAXI RANK, DROP OFF AND LOAD AND RETURN BACK SAME ROUTE
- 7.1.1.3. BEKKERSDAL MAIN TAXI RANK KHOMO-EA-HLABA (Origin), CARLETONVILLE MAIN TAXI RANK (Destination) -GPWRDMGWTS0535(10001410000M10050385)FROM BEKKERSDAL MAIN RANK, LOAD, TURN LEFT INTO KHOMO-EA-HLABA STREET, PROCEED AND TURN LEFT INTO R28, PROCEED TILL FOUR-WAY STOP (JHB-POTCH), TURN RIGHT INTO N12 WEST, PROCEED AND TURN RIGHT INTO R501, PROCEED UNTIL FOUR-WAY STOP, TURN RIGHT INTO ADNEW STREET, PROCEED OVER RAILWAY LINE INTO AGATE STREET. PROCEED ACROSS ANNAN ROAD, PROCEED INTO ONXY AVENUE, THEN TURN LEFT INTO CARLETONVILLE TAXI RANK, DROP OFF AND LOAD AND BACK THE SAME ROUTE
- 7.1.1.4. BEKKERSDAL MAIN TAXI RANK KHOMO-EA-HLABA (Origin), ELISBURG MINE TAXI RANK (Destination) -GPWRDMGWTS0537(1000141001GW00050386)FROM BEKKERSDAL MAIN RANK, LOAD, TURN LEFT INTO KHOMO-EA-HLABA STREET. PROCEED AND TURN LEFT INTO R28 TURN RIGHT INTO N12. PROCEED STRAIGHT UNTIL TURNING RIGHT INTO ROAD PASSING HILLSHAVEN, TURN LEFT INTO ROAD LEADING TO ELISBURG MINE TAXI RANK, DROP OFF AND LOAD AND RETURN BACK TO BEKKERSDAL PASS WESTONARIA
- 7.1.1.5. BEKKERSDAL MAIN TAXI RANK KHOMO-EA-HLABA (Origin), LIBANON MINE TAXI RANK (Destination) -GPWRDMGWTS0513(1001H51001GZ00050376)FROM BEKEKRSDAL MAIN RANK, LOAD, TURN LEFT INTO KHOMO-EA-HLABA STREET, PROCEED TO R28 ROAD TURN LEFT INTO R28, TURN RIGHT INTO VANDERBIJL STREET, TURN LEFT AND PROCEED OVER THE RAIL-WAY CROSSING, THEN TURN RIGHT AND LEFT THEN PROCEED STRAIGHT AND TURN RIGHT INTO BRIDGES STREET, PROCEED STRAIGHT TO LIBANON MINE TAXI RANK, DROP OFF AND LOAD

RETURN USING SAME ROUTE BACK TO BEKKERSDAL

- 7.1.1.6. BEKKERSDAL MAIN TAXI RANK KHOMO-EA-HLABA (Origin), VENTERSPOST AND TOWNSHIP PICK UP POINT NEXT TO POST OFFICE (Destination) - GPWRDMGWTS0532(1000141001H100050387)FROM BEKKERSDAL MAIN RANK, LOAD, TURN LEFT INTO KHOMO-EA-HLABA STREET, PROCEED STRAIGHT AND PASS THE R28, TURN RIGHT INTO A ROAD LEADING TO VENTERSPOST, PROCEED AND DROP OFF AT STOP SIGN, TURN RIGHT INTO VENTERSPOST PRIVATE ROAD, PROCEED AND ENTER VENTERSPOST TOWNSHIP TEMPORARY TAXI RANK NEXT TO POST OFFICE, DROP OFF AND LOAD. RETURN BACK THE SAME ROUTE
- 7.1.1.7. BEKKERSDAL MAIN TAXI RANK KHOMO-EA-HLABA (Origin), LERATON HOSPITAL TAXI RANK (Destination) -GPWRDMGWTS0531(1000141001H910050388)FROM BEKKERSDAL MAIN RANK, LOAD, TURN LEFT INTO KHOMO-EA-HLABA STREET, TURN LEFT INTO PANYA-PANYA STREET, PROCEED TO THE NORTH WEST EXIT. TURN RIGHT INTO THE ROAD BETWEEN R28 & R558, THEN STRAIGHT AND TURN LEFT INTO R559. THEN STRAIGHT AND PASS A FOURWAY STOP, AND LEFT INTO LERATONG HOSPITAL MAIN TAXI RANK, DROP OFF AND LOAD AND RETURN SAME ROUTE
- 7.1.1.8. BEKKERSDAL MAIN TAXI RANK KHOMO-EA-HLABA (Origin), COOKE 1, 2,3 & DOORNKOP MINE TAXI RANK (Destination) - GPWRDMGWTS0530(1000141001HA10050389)FROM BEKKERSDAL MAIN RANK, LOAD, TURN LEFT INTO KHOMO-EA-HLABA STREET, TURN LEFT INTO PANYA-PANYA STREET, THEN PROCEED TOWARDS THE NORTH-WEST, EXIT INTO THE ROAD BETWEEN R28 & R559, THEN TURN RIGHT INTO COOKE 2 MINE RANK, DROP OFF AND LOAD, PROCEED TO COOKE 3 MINE RANK, DROP OFF AND LOAD, PROCEED TO COOKE 1 MINE RANK, DROP OFF AND LOAD, RETURN BACK TO R559, PROCEED AND TURN LEFT INTO R558, PROCEED AND RETURN THE SAME ROUTE TO BEKKERSDAL
- 7.1.1.9. BEKKERSDAL MAIN TAXI RANK KHOMO-EA-HLABA (Origin), LENASIA & BARA MAIN TAXI RANK (STATRADE ROUTE MALL) (Destination) - GPWRDMGWTS0521(1000141001H200050390)FROM BEKKERSDAL MAIN RANK, RIGHT INTO KHOMO-EA-HLABA STREET, LOAD, THEN TURN LEFT INTO R28, THEN TURN LEFT INTO N12 LEADING TO JOHANNESBURG, THEN TURN RIGHT INTO R558 LEADING TO LENASIA, THEN TURN LEFT AND PROCEED OVER THE RAILWAY CROSSING, PROCEED TO MAIN RANK TRADE ROUTE MALL, DROP OFF, THEN BACK TO N12 LEADING TO JOHANNESBURG, THEN TURN LEFT INTO OLD POTCHEFSTROOM ROAD. STRAIGHT, PASS PROTEA GARDENS MALL, DROP OFF, PROCEED TO MOROKA POLICE STATION, DROP OFF ALONG THE ROAD, PROCEED TO PIMVILLE, DROP OFF, PROCEED TO BARAGWANATH TAXI RANK, DROP OFF 20

AND LOAD AND RETURN THE SAME ROUTE.

- 7.1.1.1 BEKKERSDAL MAIN TAXI RANK KHOMO-EA-HLABA (Origin), WESTERN AREAS MINE MAIN TAXI RANK (Destination) - GPWRDMGWTS0517(1000141001GV00050391)FROM BEKKERSDAL MAIN RANK KHOMO-EA-HLABA STREET, LOAD,TURN LEFT INTO R28 PROCEED, PROCEED PAST SIMUNYE SETTLEMENT, PROCEED TO FOUR WAY STOP, DROP OFF AND LOAD THEN TURN LEFT INTO N12, THEN TURN RIGHT INTO A PRIVATE ROAD LEADING STRAIGHT TO WESTERN AREAS MINE TAXI RANK, DROP OFF AND LOAD AND RETURN THE SAME ROUTE
- 7.1.1.1 BEKKERSDAL MAIN TAXI RANK KHOMO-EA-HLABA (Origin), WESTONARIA MAIN TAXI RANK (EDWARD STREET) (Destination) - GPWRDMGWTS0505(1000141001GU00050392)FROM BEKKERSDAL MAIN TAXI RANK, LOAD, TURN RIGHT INTO KHOMO-EA-HLABA STREET, PROCEED AND TURN LEFT INTO R28, PROCEED AND TURN RIGHT INTO VAN DER BEIJL STREET. DROP OFF AND PICK UP, PROCEED TO GRINAKER, DROP OFF AND PICK UP, THEN TURN LEFT TO RAILWAY CROSSING, THEN TURN RIGHT INTO INDUSTRIAL AREA INTO DARFCALL STREET, PROCEED AND TURN LEFT INTO EDWARD AVENUE, PROCEED AND TURN RIGHT INTO THE WESTONARIA EDWARD STREET TAXI RANK. DROP OFF AND LOAD.

RETURN THE SAM EROUTE

ALTERNATIVELY: FROM R28, DROP OFF AT REAKAGA ROAD, PROCEED AND TURN BACK INTO EDWARD STREET, PROCEED ON EDWARD AND DROP OFF ALONG THE ROAD, PROCEED UNTIL YOU EBTER THE WESTONARION EDWARD STREET TAXI RANK

RETURN: TURN RIGHT INTO FORBES STREET, TURN LEFT INTO BOTHA STREET, TURN RIGHT INTO EDWARD STREET, AND PROCEED THROUGH THE SAME ROUTE TO BEKKERSDAL MAIN TAXI RANK.

- 7.1.1.1 BEKKERSDAL MAIN TAXI RANK KHOMO-EA-HLABA (Origin), CARLETONVILLE MAIN TAXI RANK (Destination) -GPWRDMGWTS0529(10001410000M10050393)FROM BEKKERSDAL TAXI RANK ON KHOMO-EA-HLABA STREET, LOAD, TURN LEFT INTO R28, PROCEED PAST SIMUNYE SETTLEMENT UNTIL FOURWAY STOP (JOHANNESBURG-POTCHEFSTROOM). TURN RIGHT INTO N12 WEST, PROCEED AND TURN RIGHT INTO R501, PROCEED TO COROBRICK, DROP OFF, PROCEED TO EAST-DRIEFONTEIN ROAD, DROP OFF, PROCEED TO WEST-DRIEFONTEIN ROAD, DROP OFF, PROCEED TO FOURWAY STOP, TURN RIGHT INTO AGNEW ROAD, PROCEED OVER RAILWAY LINE INTO AGATE STREET, PROCEED PASS ANNAN ROAD, THEN TURN INTO ONXY AVENUE, AND THEN TURN LEFT INTO CARLETONVILLE TAXI RANK, DROP OFF AND LOAD AND BACK THE SAME ROUTE
- 7.1.1.1 BEKKERSDAL MAIN TAXI RANK KHOMO-EA-HLABA (Origin), JOHANNESBURG WANDERES MAIN RANK (Destination) - GPWRDMGWTS0524(1000141001H600050394)FROM BEKKERSDAL TAXI RANK, LOAD, PROCEED INTO KHOMO-EA-HLABA STREET, PROCEED PASS BEKKERSDAL WEST CLINIC UNTIL STOP SIGN, TURN RIGHT INTO R28. AT THE FOUR-WAY STOP, TURN LEFT INTO N12, PROCEED PASS ZUURBEKOM GARAGE, DROP OFF AND PICK UP, PROCEED TO LENZ N12 ROBOT, DROP OFF ALONG THE ROAD, PROCEED PASS THE SOWETO TURN-OFF, PROCEED ON N12, TURN LEFT INTO M2 EAST AND THEN TURN INTO RISSIK STREET. TURN RIGHT INTO BREE STREET AND THEN TURN LEFT INTO WANDERERS STREET, PROCEED AND ENTER WANDERES TAXI RANK. DROP OFF AND LOAD AND BACK THE SAME ROUTE.
- 7.1.1.1 BEKKERSDAL MAIN TAXI RANK KHOMO-EA-HLABA (Origin), MACHAENENG TAXI RANK (Destination) -GPWRDMGWTS0547(1000141001H800050395)FROM BEKKERSDAL TAXI RANK, LOAD, TURN LEFT INTO KHOMO-EA-HLABA STREET, PROCEED AND TURN LEFT INTO R28 TO VEREENIGING, PROCEED AND PASS THE JHB-POTCH FOUR-WAY STOP. PROCEED ON R28 AND TURN LEFT INTO GOLDEN HIGHWAY, AND TURN RIGHT INTO EVATON. COLLECT HAWKERS FROM THE FOLLOWING ADDRESS – 293 AVENDAL RD, 276 BATES ROAD, 293 WEST ROAD, 380 AVONDAL ROAD, 277 AVONDAL RD BACK THE SAME ROUTE
- 7.1.1.1 WESTONARIA MAIN TAXI RANK (FORGES STREET) (Origin), RANDFONTEIN STATION MAIN TAXI RANK (Destination) - GPWRDMGWTS0501(1001GT1001G110050397)FROM WESTONARIA FORBES STREET MAIN TAXI RANK, LOAD, PROCEED INTO FORBES STREET, PROCEED INTO BOTHA STREET, PROCEED TO EDWARD STREET, PROCEED INTO R28, DROP-OFF AND LOAD NEXT TO SEGAETSHO ROAD, PROCEED TO NGQONYELA STREET, DROP -OFF AND PICK UP, PROCEED TO FOUR WAYS STOP, DROP OFF, PROCEED TO RANDFONTEIN MAIN REEF ROAD AND THEN TURN LEFT INTO TWEEDE STREET, TURN RIGHT INTO VILLAGE STREET, DROP OFF, AND LOAD. RETURN THE SAME ROUTE
- 7.1.1.1 BEKKERSDAL MAIN TAXI RANK KHOMO-EA-HLABA (Origin), RANDFONTEIN STATION MAIN TAXI RANK (Destination) - GPWRDMGWTS0525(1000141001G110050398)FROM KHOMO-EA-HLABA STREET, LOAD, TURN RIGHT INTO R28 TO RANDFONTEIN, PROCEED TO PELZVALLEY ROAD, DROP OFF AND PICK UP ALONG THE

ROAD, PROCEED TO SEGAETSHO ROAD, DROP OFF AND PICK UP, PROCEED TO NGQONYELA STREET, DROP OFF AND PICK UP, PROCEED TO FOUR WAY STOP, DROP OFF, PROCEED TO RANDFONTEIN MAIN REEF ROAD, TURN LEFT INTO TWEEDE STREET, AND TURN RIGHT INTO VILLAGE STREET, DROP OFF, PROCEED TO SUTHERLAND STREET, TURN LEFT AND ENTER RANDFONTEIN STATION MAIN TAXI RANK, DROP OFF AND LOAD AND RETURN SAME ROUTE.

- 7.1.1.1 WESTONARIA MAIN TAXI RANK (DAVIES STREET) (Origin), LEEUDOORN MINE TAXI RANK (Destination) -GPWRDMGWTS0512(1000VO1001GY00050399)FROM WESTONARIA DAVIES STREET MAIN RANK, LOAD, TURN LEFT INTO PRESIDENT STEIN STREET, PROCEED AND TURN RIGHT INTO VAN BIEBEEK STREET, TURN RIGHT INTO JAN BLIGNAUT ROAD, PROCEED AND JOIN N12 LEADING TO POTCEFSTROOM, THEN TURN LEFT INTO A PRIVATE ROAD, DROP OFF AND LOAD, PROCEED PASS GLENHARVIE, THEN TURN RIGHT INTO A PRIVATE ROAD LEADING TO LEEUDORN MINE TAXI RANK, DROP OFF AND LOAD AND RETURN THE SAME ROUTE
- 7.1.1.1 WESTONARIA MAIN TAXI RANK (DAVIES STREET) (Origin), POORTJIE MAIN TAXI RANK (Destination) -GPWRDMGWTS0515(1000VO1001H000050400)FROM WESTONARIA DAVIES STREET RANK, LOAD, PROCEED INTO PRESIDENT STREET, PROCEED INTO NEPTUNUS STREET, THEN TURN RIGHT INTO R28, PROCEED PASS FOUR WAY STOP, ALONG R28 DROP OFF, PROCEED TO ENGEN GARAGE DROP OFF AND PICK UP, PROCEED TO JACHFONTEIN, DROP OFF AND PICK UP, PROCEED AND TURN LEFT INTO A ROAD LEADING TO POORTJIE MAIN RANK, DROP OFF AND LOAD AND RETURN THE SAME ROUTE
- 7.1.1.1 BEKKERSDAL MAIN TAXI RANK KHOMO-EA-HLABA (Origin), WESTERN AREAS MINE MAIN TAXI RANK (Destination) - GPWRDMGWTS0538(1000VO1001GV00050401)FROM BEKKERSDAL MAIN TAXI RANK, LOAD, TURN LEFT INTO KHOMO-EA-HLABA STREET, TURN LEFT INTO R28, PROCEED PAST SIMUNYE SETTLEMENT, TURN LEFT INTO N12, THEN TURN RIGHT INTO PRIVATE ROAD LEADING TO WESTERN AREAS MINE TAXI RANK, DROP OFF AND LOAD. AND RETURN THE SAME ROUTE
- 7.1.1.2 WESTONARIA MAIN TAXI RANK (DAVIES STREET) (Origin), KLOOF MINE TAXI RANK (Destination) -GPWRDMGWTS0510(1000VO1001GX00050404)FROM WESTONARIA DAVIES STREET TAXI RANK, LOAD, TURN LEFT INTO PRESIDENT STYN STREET, TURN RIGHT INTO VAN RIEBEECK STREET, TURN RIGHT INTO JAN BLIGNAUT STREET, THEN TURN RIGHT INTO N12 LEADING TO POTCHEFSTROOM, THEN TURN LEFT INTO A PRIVATE ROAD, DROP OFF AND PICK UP, TURN LEFT INTO BURNSKLOOF DRIVE, DROP OFF NEXT TO TOTAL GARAGE, PROCEED AND TURN LEFT INTO WATERKLOOF STREET, PROCEED PASS FOURWAY STOP, TURN RIGHT INTO BLOMSKLOOF DRIVE, PROCEED AND DROP OFF, AND PICK UP AT SPAR, PROCEED AND TURN RIGHT INTO BLOMSKLOOF STREET, DROP OFF, PROCEED AND TURN LEFT INTO PROTEA AVENUE, DROP OFF, TURN BACK AT PINE STREET AND RETURN ALONG PROTEA AVENUE, TURN LEFT INTO GLENHARVIE ROAD, PROCEED PASS KLOOF MINE MAIN OFFICES, PROCEED AND TURN LEFT NEXT TO THE KLOOF OLD POST OFFICES, PROCEED AND TURN RIGHT INTO THE MINE MAIN GATE, PROCEED INTO THE MINE TAXI RANK, DROP OFF AND LOAD.RETURN THE SAME ROUTE
- 7.1.1.2 WESTONARIA MAIN TAXI RANK (EDWARD STREET) (Origin), COOKE 3 MINE TAXI RANK (Destination) -GPWRDMGWTS0527(1001GU1001HB10050405)FROM WESTONARIA EDWARD STREET MAIN TAXI RANK, LOAD, TURN RIGHT FORBES STREET, PROCEED AND TURN LEFT INTO VAN REEBIEK STREET, TURN LEFT INTO NEPTUNUS STREET, TURN RIGHT INTO R28, TURN LEFT INTO N12, PROCEED PASS SIMUNYE EXT 4, TURN LEFT INTO COOK SECTION PRIVATE RD, PROCEED ACROSS RAILWAY LINE, PROCEED AND ENTER COOK 3 MINE TAXI RANK, DROP OFF AND LOAD. RETURN THE SAME ROUTE
- 7.1.1.2 WESTONARIA MAIN TAXI RANK (DAVIES STREET) (Origin), ELISBURG MINE TAXI RANK (Destination) -GPWRDMGWTS0509(1000VO1001GW00050402)FROM WESTONARIA DAVIES STREET RANK, LOAD, PROCEED INTO PRESIDENT STREET, PROCEED INTO VAN RIEBEECK STREET, PROCEED INTO NEPTUNUS STREET, THEN TURN RIGHT INTO R28, PROCEED PASS FOUR WAY STOP, DROP OFF AND PICK UP ALONG R28, PROCEED INTO R28 ROAD LEADING TO VEREENIGING, THEN TURN RIGHT INTO A PRIVATE ROAD PASSING HILLSHAVEN, DROP OFF AND PICK UP, THEN PROCEED INTO D1520 ROAD, TURN LEFT INTO A PRIVATE ROAD LEADING TO ELISBURG MINE TAXI RANK. DROP OFF AND LOAD AND RETURN THE SAME ROUTE.
- 7.1.1.2 WESTONARIA MAIN TAXI RANK (DAVIES STREET) (Origin), LENASIA & BARA STATION MAIN TAXI RANK (TRADE ROUTE MALL) (Destination) GPWRDMGWTS0522(1000VO1001H300050403)FROM WESTONARIA DAVIES STREET RANK, LOAD, PROCEED INTO PRESIDENT STREET, PROCEED INTO VAN RIEBEECK STREET, PROCEED INTO NEPUTUNUS STREET, TURN RIGHT INTO R28, THEN LEFT INTO N12, PROCEED TO ZUURBEKOM GARAGE, DROP OFF AND LOAD, PROCEED INTO R558, LEADING TO LENASIA, PROCEED OVER THE RAILWAY CROSSING, PROCEED TO TRADE ROUTE MALL MAIN RANK, DROP OFF BACK, RETURN BACK TO N12 LEADING TO JOHANNESBURG, THEN TURN LEFT INTO OLD POTCHEFSTROOM ROAD, PROCEED TO 22

PROTEA GARDEN MALL, DROP OFF, PROCEED TO MOROKA POLICE STATION, DROP OFF ALONG THE ROAD, PROCEED TO PIMVILLE, DROP OFF ALONG THE ROAD, PROCEED TO BARAGWANATH TAXI RANK, DROP OFF AND LOAD. AND RETURN THE SAME ROUTE

- 7.1.1.2 WESTONARIA MAIN TAXI RANK (DAVIES STREET) (Origin), VENTERSPOST AND TOWNSHIP PICK UP POINT NEXT TO POST OFFICE (Destination) - GPWRDMGWTS0520(1001GU1001H100050406)FROM WESTONARIA FORBES RANK, LOAD, TURN LEFT INTO FORBES STREET, THEN LEFT INTO CONDRINGTON STREET, THEN RIGHT OVER THE RAILWAY CROSSING, PROCEED AND TURN LEFT INTO VANDERBIJL STREET, PROCEED STRAIGHT TO VENTERPOST MINE, DROP OFF AND LOAD, THEN PROCEED TO VENTERPOST TOWNSHIP, DROP OFF AND LOAD. AND RETURN THE SAME ROUTE.
- 7.1.1.2 WESTONARIA MAIN TAXI RANK (DAVIES STREET) (Origin), RANDFONTEIN STATION MAIN TAXI RANK (Destination) - GPWRDMGWTS0526(1001GT1001G110050407)FROM FORBES STREET TAXI RANK, LOAD, PROCEED INTO FORBES STREET, PROCEED INTO BOTHA STREET, PROCEED UP TO EDWARDS STREET, TURN RIGHT INTO R28, PROCEED TO PEZVALLEY ROAD, DROP OFF, PROCEED TO SEGAETSHO ROAD DROP OFF, PROCEED TO NGQONYELA STREET, DROP OFF, PROCEED TO FOUR-WAY STOP, DROP OFF, PROCEED TO MAIN REEF ROAD IN RANDFONTEIN, TURN LEFT INTO TWEEDE STREET, TURN RIGHT INTO VILLAGE STREET, DROP OFF, PROCEED TO SUTHERLAND STREET, TURN LEFT INTO RANDFONTEIN STATION TAXI RANK, DROP OFF AND LOAD AND RETURN THE SAME ROUTE.
- 7.1.1.2 BEKKERSDAL MAIN TAXI RANK KHOMO-EA-HLABA (Origin), LEEUDOORN MINE TAXI RANK (Destination) -GPWRDMGWTS0511(1001H51001GY00051613)FROM BEKKERSDAL MAIN TAXI RANK, LOAD, TURN RIGHT INTO KHOMO-EA-HLABA STREET, PROCEED TO R28 ROAD, TURN LEFT INTO R28, THEN TURN RIGHT INTO N12, LEADING TO POTCHEFSTROOM, THEN TURN LEFT INTO A PRIVATE ROAD, DROP OFF AND LOAD, PROCEED PASS GLENHARVIE, THEN TURN RIGHT INTO A PRIVATE ROAD LEADING TO LEEUDORN MINE TAXI RANK DROP OFF AND LOAD AND RETURN THE SAME ROUTE.
- 7.1.1.2 WESTONARIA MAIN TAXI RANK (DAVIES STREET) (Origin), LIBANON MINE TAXI RANK (Destination) -GPWRDMGWTS0514(1000VO1001GZ00051614)FROM WESTONARIA DAVIES STREET TAXI RANK, LOAD, TURN LEFT INTO PRESIDENT STYN STREET, TURN RIGHT INTO BOTHA STREET WHICH JOINS BRIDGES STREET, THEN PROCEED STRAIGHT TO LIBANON MINE TAXI RANK. DROP OFF AND LOAD. AND RETURN THE SAME ROUTE
- 7.1.1.2 WESTONARIA MAIN TAXI RANK (DAVIES STREET) (Origin), CARLETONVILLE MAIN TAXI RANK (Destination) -GPWRDMGWTS0528(1000VO10000M10051617)FROM DAVIES STREET TAXI RANK, LOAD, PROCEED INTO ALLEN STREET, TURN RIGHT INTO BOTHA STREET, TURN LEFT INTO LIBANON GOLD MINE PRIVATE ROAD, THEN TURN RIGHT INTO N12 (JOHANNESBURG-POTCHEFSTROOM ROAD), THEN TURN RIGHT INTO R501, PROCEED PASS COROBRICK, DROP OFF, PROCEED TO EAST-DRIEFONTEIN ROAD, DROP OFF, PROCEED TO WEST-DRIEFONTEIN ROAD, DROP OFF, PROCEED TO FOUR WAY STOP, TURN INTO AGNEW STREET, PROCEED OVER RAILWAY LINE INTO AGATE STREET,PROCEED PASS ANNAN ROAD, THEN TURN INTO ONYX AVENUE, THEN TURN LEFT INTO CARLETONVILLE TAXI RANK, DROP OFF AND LOAD. AND BACK SAME ROUTE.
- 7.1.1.2 BEKKERSDAL MAIN TAXI RANK KHOMO-EA-HLABA (Origin), KLOOF MINE TAXI RANK (Destination) -GPWRDMGWTS0519(1001H51001GX00050378)FROM BEKKERSDAL MAIN RANK INTO KHOMO-EA-HLABA STREET, LOAD, TURN LEFT INTO R28, PROCEED PAST SIMUNYE SETTLEMENT INTO FOURWAY STOP, THEN TURN RIGHT INTO N12, PROCEED TILL PROTEA, DROP OFF AND LOAD ALONG THE ROAD, PROCEED TILL LIBANON PRIVATE ROAD, DROP OFF AND PICK UP ALONG THE ROAD, PROCEED AND TURN LEFT INTO GLENHARVIE PRIVATE ROAD, PROCEED AND TURN LEFT INTO BARNSKLOOF DRIVE, DROP OFF AND PICK UP NEXT TO TOTAL GARAGE, PROCEED AND DROP OFF ALONG THE ROAD TILL STOP SIGN, THEN TURN LEFT INTO WATERSKLOOF STREET, PROCEED PASSING FOUR-WAY STOP, TURN RIGHT INTO BLOMSKLOOF STREET, DROP OFF AND PICK UP AT SPAR, PROCEED AND TURN RIGHT INTO DEVILLIERS KLOOF STREET, DROP OFF AND PICK UP TILL T-JUNCTION, TURN LEFT INTO PROTEA STREET, PROCEED AND DROP OFF/PICK UP TILL PINE STREET AND RETURN THE SAME ROUTE, TURN LEFT INTO GLENHARVIE/KLOOF PRIVATE ROAD, PROCEED PASS KLOOF MINE OFFICES, DROP OFF AND PICK UP ALONG THE ROAD, PROCEED TO THREE WAY STOP AND TURN LEFT INTO KLOOF MINE TAXI RANK, DROP OFF AND LOAD AND BACK THE SAME ROUTE.
- 7.1.1.3 BEKKERSDAL MAIN TAXI RANK KHOMO-EA-HLABA (Origin), POORTJIE MAIN TAXI RANK (Destination) -GWRDMGWTS0539(1001H51001H000050377)FROM BEKKERSDAL KHOMO-EA-HLABA TAXI RANK, LOAD, TURN LEFT INTO KHOMO-EA-HLABA STREET, PROCEED AND TURN LEFT INTO R28, PROCEED PASS FOURWAY STOP (JHB-POTCH), PROCEED ON R28 AND ENTER POORTJIE MAIN TAXI RANK, DROP OFF AND LOAD AND BACK USING SAME ROUTE TO BEKKERSDAL VIA WESTONARIA

- 7.1.1.3 BEKKERSDAL MAIN TAXI RANK KHOMO-EA-HLABA (Origin), ELISBURG MINE TAXI RANK (Destination) -GPWRDMGWTS0518(1000141001GW00050379)FROM BĚKKERSDAL MAIN RANK INTO KHÒMO-EA-HLABA STREET, LOAD; PROCEED TO R28 ROAD, TURN LEFT INTO R28, THEN PROCEED STRAIGHT AND CROSS THE FOUR WAY STOP, DROP OFF AND PICK UP, THEN TURN RIGHT INTO A ROAD WHICH PASSES HILLSHAVEN, THEN TURN LEFT INTO A ROAD LEADING TOWARD THE MINE AND TURN LEFT INTO A PRIVATE MINE ROAD LEADING TO ELISBURG MINE RANK AND RETURN THE SAME ROUTE
- 7.1.1.3 BEKKERSDAL MAIN TAXI RANK KHOMO-EA-HLABA (Origin), POORTJIE MAIN TAXI RANK (Destination) GPWRDMGWTS0516(1000141001H000050380)FROM BEKKERSDAL MAIN RANK KHOMO-ÈA-HLABA ŚTREET. LOAD, TURN LEFT INTO R28, PROCEED PAST SIMUNYE SETTLEMENT, PROCEED PASS FOUR WAY STOP, PROCEED ALONG R28 TO ENGEN GARAGE, DROP OFF AND PICK UP, THEN PROCEED STRAIGHT ALONG A ROAD LEADING TO VEREENIGING THEN TURN LEFT INTO A ROAD LEADING TO POORTJIE TAXI RANK, DROP OFF AND LOAD AND RETURN THE SAME ROUTE.
- 7.1.1.3 WESTONARIA MAIN TAXI RANK (DAVIES STREET) (Origin), WESTERN AREAS MINE MAIN TAXI RANK (Destination) GPWRDMGWTS0508(1000141001GV00050381)FROM WESTONARIA DAVIES STREET RANK, LOAD, PROCEED INTO PRESIDENT STREET, PROCEED INTO VAN RIEBECK STREET, PROCEED INTO NEPTUNUS STREET, THEN TURN RIGHT INTO R28, PROCEED AND TURN LEFT INTO N12, THEN TURN RIGHT INTO A PRIVATE ROAD LEADING STRAIGHT TO WESTERN AREAS MINE TAXI RANK, DROP OFF AND LOAD AND RETURN THE SAME ROUTE.
- 7.1.1.3 BEKKERSDAL MAIN TAXI RANK KHOMO-EA-HLABA (Origin), LEEUDOORN MINE TAXI RANK (Destination) -GPWRDMGWTS0533(1000141001GY00050382)FROM BEKKERSDAL MAIN RANK, LOAD, TURN LEFT INTO KHOMO-EA-HLABA STREET, PROCEED AND TURN LEFT INTO R28, THEN TURN RIGHT INTO N12, TURN LEFT INTO PRIVATE ROAD PASSING GLENHARVIE, THEN TURN RIGHT INTO LEEUDORN MINE TAXI RANK, DROP OFF AND LOAD.

AND RETURN SAME ROUTE

1) AOGPGP0110821 2) HG MATJEKE 6301195572082 3	3) 5177 RAMASIA STREET, MOHLAKENG, RANDFONTEIN, 1759 KAGISO JHB BARA TRANSPORT SERVICES	
4) not available New OL	5) 1 x 13 (Seating)	
6)	Gazette Number: WR30 (18 Apr 2012)	

- 7.1.) Proposed List of Routes
- 7.1.1.) Minibus taxi-type service
- 7.1.1.1. LERATONG HOSPITAL MAIN TAXI RANK (Origin), JOHANNESBURG PARK CITY MAIN TAXI RANK (Destination) -GPWRDMKJBTS0601(1001H91001KS10053947)DEPART FROM LERATONG HOSPITAL MAIN TAXI RANK, TURN RIGHT INTO ADCOCK STREET, PROCEED TO THE INTERCECTION AND TURN LEFT INTO MAIN REEF ROAD. PROCEED PASS ROODEPOORT, PASS ROBERTSVILLE, PASS STORMHILL, PASS HIGH GATE SHOPPING CENTER, PROCEED WITH R41 PASS CRISIS, PAS FORDSBURG, PROCEDD PASS JHB CENTRAL POLICE STATION INTO MARKET STREET, TURN LEFT INTO SOUR STREET, PROCEED AND TURN RIGHT INTO BREE STREE, PROCEED AND TURN LEFT INTO RISSIK STREET, TURN RIGHT INTO DE VILLIERS STREET, TURN LEFT INTO WANDERES STREET, PROCEED INTO JHB PARK CITY MAIN TAXI RANK.

RETURN TRIP: TURN RIGHT INTO WONDERES STREET, TURN RIGHT INTO DE VILLIERS, TURN RIGHT INTO RISSKIK, PROCEED AND TURN LEFT INTO WOLMARANS STREET, PROCEED AND TURN RIGHT INTO MI SOUTH. TURN RIGHT INTO M2 WEST ROODEPORT, PROCEED INTO MAIN REEF ROAD AND TURN RIGHT INTO ADCOCK STREET AND TURN LEFT INTO LERATONG HOSPITAL MAIN TAXI RANK DURING THE TRIPS, BOTH TO AND FROM THERE ARE DROP OFFS AND LOADS.

7.1.1.2. KRUGERSDORP STATION MAIN TAXI RANK (Origin), JOHANNESBURG PARK CENTRAL TAXI RANK/JACK MINCER (Destination) - GPWRDMKJBTS0602(1000CE1001KS10053948)DEPART FROM KRUGERSDORP STATION MAIN TAXI RANK TURN RIGHT INTO MARKET STREET, PROCEED AND TURN RIGHT INTO LUIPARD STREET. PROCEED INTO MAIN ROAD, PROCEED AND PASS LUIPARDSVLEI STATION, PROCEED AND TURN RIGHT INTO ONDERKKERS ROAD, PROCEED RIGHT UP TO BRAAMFONTEIN, PROCEED INTO SMITH STREET, TURN RIGHT INTO HARRISON, TURN LEFT INTO DEVILLIERS, TURN LEFT INTO WONDERES AND LEFT INTO JHB PARK CITY MAIN TAXI RANK. BACK THE SAME ROUTE

DURING THE TRIPS, BOTH TO AND FROM THERE ARE DROP OFFS AND PICK-UPS, UP-TO AND AFTER HENDRIEK POTGIETER.

7.1.1.3. SWANNEVILLE (LUSAKA) EXT 2&3 MAIN TAXI RANK (Origin), JOHANNESBURG PARK CITY MAIN TAXI RANK (Destination) - GPWRDMKJBTS0603(1001HF1001KS10053949)DEPART FROM SWANNEVILLE (LUSAKA) EXT 2 AND 3, TURN RIGHT INTO THIRD AVENUE, PROCEED AND TURN LEFT INTO FIRST AVENUE, PROCEED AND TURN RIGHT INTO MAIN REEF ROAD RIGHT THROUGH TO JHB, PROCEED INTO MARKET STREET AND TURN LEFT INTO SOUR STREET, TURN RIGHT INTO BREE STREET AND TURN LEFT INTO RISSIK AND LEFT INTO WANDERES, TURN LEFT INTO THE PARK CITY MAIN TAXI RANK

RETURN TRIP :

FROM JHB PARK CITY MAIN TAXI RANK, TURN RIGHT INTO WANDERERS STREET, TURN RIGHT INTO DE VILIERS, TURN RIGHT INTO RISSIK STREET, PROCEED AND TURN LEFT INTO WOLMARANS STREET, PROCEED AND TURN RIGHT INTO M1 SOUTH, PROCEED AND TURN RIGHT INTO M2 WEST, PROCEED AND TURN LEFT INTO MAIN REEF ROAD STRAIGHT RIGHT THROUGH UNTILL YOU TURN LEFT INTO FIRST AVENUE, TURN RIGHT INTO THIRD AVENUE, TURN LEFT INTO THE SWANNEVILLE (LUSAKA) MAIN TAXI RANK EXT 2 AND 2

DURING THE TRIPS, BOTH TO AND FROM THERE ARE DROP OFFS AND PICK-UPS, UP-TO AND AFTER HIGH GATE SHOPPNG CENTER.

7.1.1.4. SWANEVILLE (LUSAKA) TEMPORARY ALLOCATED TAXI RANK AT THE BEGINNING OF SAN PIPER STREET (Origin), JOHANNESBURG PARK CITY MAIN TAXI RANK (Destination) -GPWRDMKJBTS0604(1001HF1001KS10053950)DEPART FROM SWANEVILLE(LUSAKA) TEMPORARY ALLOCATED TAXI RANK AT THE BEGINNING OF SAN PIPER STREET,PROCEED AND TURN RIGHT INTO GEBA STREET, PROCEED AND TURN RIGHT INTO MAIN REEF ROAD RIGHT THROUGH TO JHB, PROCEED INTO MARKET STREET AND TURN LEFT INTO SAUER STREET, TURN RIGHT INTO BREE STREET AND TURN LEFT INTO RISSIK, TURN RIGHT INTO DE VILLIERS AND LEFT INTO WANDERES, TURN LEFT INTO THE PARK CITY MAIN TAXI RANK

RETURN TRIP :

FROM JHB PARK CITY MAIN TAXI RANK, TURN RIGHT INTO WANDERERS STREET, TURN RIGHT INTO DE VILIERS, TURN RIGHT INTO RISSIK STREET, PROCEED AND TURN LEFT INTO WOLMARANS STREET, PROCEED AND TURN RIGHT INTO M1 SOUTH, PROCEED AND TURN RIGHT INTO M2 WEST, PROCEED AND TURN LEFT INTO MAIN REEF ROAD STRAIGHT RIGHT THROUGH UNTILL YOU TURN LEFT INTO GEBA STREET, TURN LEFT INTO SAN PIPER STREET, PROCEED TO SWANEVILLE (LUSAKA) TEMPORARY ALLOCATED TAXI RANK AT THE BEGINNING OF SAN PIPER STREET.

DURING THE TRIPS, BOTH TO AND FROM THERE ARE DROP OFFS AND PICK-UPS, UP-TO HIGHGATE AND AFTER HIGHGATE ON RETURN TRIPS.

- 7.1.1.5. LERATONG HOSPITAL MAIN TAXI RANK (Origin), BARAGWANATH MAIN TAXI RANK (JOHANNESBURG) (Destination) - GPWRDMKJBTS0605(1001FB1001GE10053951)DEPART FROM LERATONG HOSPITAL MAIN TAXI RANK, TURN RIGHT INTO ADCOCK ROAD, PROCEED INTO IMPALA ROAD RIGHT THROUGH UP TO PROTEA GLEN, TURN LEFT BOULEVARD ROAD, PROCEED TO MDLALOSE ROAD, TURN RIGHT INTO NDABA STREET, TURN LEFT INTO M68, PROCEED RIGHT THROUGH UP TO BARAGWANATH HOSPTAL MAIN TAXI RANK. RETURN USING SAME ROUTE DURING THE TRIPS TO BARAGWANATH HOSPITAL MAIN TAXI RANK THERE IS ONLY OFFLOADING AND PICK-UPS ON RETURN TRIPS ONLY.
- 7.1.1.6. SWANEVILLE (LUSAKA) TEMPORARY ALLOCATED TAXI RANK AT THE BEGINNING OF SAN PIPER STREET (Origin), BARAGWANATH MAIN TAXI RANK (JOHANNESBURG) (Destination) -GPWRDMKJBTS0606(1001HF1001GE10053952)DEPART FROM SWANNEVILLE (LUSAKA) TEMPORARY ALLOCATED TAXI RANK AT THE BEGINNING OF SAN PIPER STREET, PROCEED AND TURN RIGHT INTO MAIN REEF ROAD, PRCEED AND TURN LEFT INTO IMPALA ROAD RIGHT THROUGH UP TO PROTEA GLEN, TURN LEFT INTO BOULEVARD ROAD, PROCEED TO MDLALOSE ROAD, TURN RIGHT INTO INDABA DRIVE, TURN LEFT INTO M68, PROCEED RIGHT THROUGH UP TO BARAGWANATH HOSPTAL MAIN TAXI RANK. RETURN USING SAME ROUTE DURING THE TRIPS TO BARAGWANATH HOSPITAL MAIN TAXI RANK THERE IS ONLY OFFLOADING AND PICK-UPS ON RETURN TRIPS ONLY.
- 7.1.1.7. LERATONG HOSPITAL MAIN TAXI RANK (Origin), LENASIA STATION MAIN TAXI RANK (Destination) -GPWRDMKJBTS0607(1001FB1001HJ10053953)DEPART FROM LERATONG MAIN TAXI RANK, TURN RIGHT INTO ADCOCK ROAD, ENTER INTO IMPALA ROAD, PROCEED INTO R558, PASS GREEN VILLAGE AND PROTEA GLEN

T-JUCTION, TURN LEFT INTO R559, CROSS POTCH ROAD. TURN LEFT INTO R558 TO LENZ/SYFERFONTEIN. PROCEED ON R558 LENS ROAD, CROSS OVER RAIL LINE AND TURN RIGHT INTO LENASIA DRIVE - INTO THE LENASIA STATION MAIN RANK ON THE LEFT. VARIOUS PICK-UPS AND DROP-OFFS ALONG THE ROAD TO AND FROM

7.1.1.8. SWANEVILLE (LUSAKA) TEMPORARY ALLOCATED TAXI RANK AT THE BEGINNING OF SAN PIPER STREET (Origin), RANDFONTEIN MAIN TAXI RANK (Destination) - GPWRDMKJBTS0608(1001HF1001G510053954)FROM SWANEVILLE MAIN TAXI RANK ROAD PASS EXT 12, ENTER GEBA STREET INTO KAGISO AVENUE, TURN LEFT INTO MAIN REEF ROAD, R41, PROCEED AND TURN RIGHT INTO M13, ALTERNATIVELY STRAIGHT THROUGHT R41 UNTIL YOU ENTER OLD MAIN REEF ROAD, ENTER AZAADVILLE, TURN LEFT INTO TAJ MAHAL, TURN RIGHT INTO AZAADVILE AVE, TURN RIGHT INTO OLD MAIN REEF ROAD, PASS PONGWENI, TURN LEFT INTO MAIN REEF R28, TURN INTO CEMETRY RD, LEFT INTO RAILWAY STREET, TURN RIGHT INTO SUTHERLAND, TURN RIGHT INTO THE STATION MAIN TAXI RANK. RETURN BACK THE SAME ROUTE.

DROP OFF IN AZAADVILLE ON FORWARD TRIP AND PICK UP ON RETURN TRIP.

7.1.1.9. SWANNEVILLE (LUSAKA) EXT 2&3 MAIN TAXI RANK (Origin), RANDFONTEIN STATION MAIN TAXI RANK (Destination) - GPWRDMKJBTS0609(1001HF1001G110053955)FORM SWANNEVILLE (LUSAKA) EXT2 & 3 MAIN TAXI RANK, TURN RIGHT INTO THIRD AVE, TURN LEFT INTO FIRST AVE, TURN LEFT INTO MAIN FEEF RD R41, PROCEED AND TURN LEFT INTO MALGHUM RD, PASS RANDFONTEIN POLICE STATION INTO SUTHERLAND AVE, TURN RIGHT INTO STATION RD INTO MAIN RANK

RETURN ROUTE: FROM THE STATION MAIN RANK TURN LEFT INTPO STATION MAIN RD, ENTER RAILWAY STREET, TURN RIGHT INTO 9TH STREET TURN LEFT INTO MAIN REEF RD R28, TURN RIGHT INTO MAIN REEF RD R41, TURN RIGHT INTO FIRST AVE, TURN RIGHT INTO THIRD AVE AND ENTER THE MAIN RANK

FROM MALGHUM RD DROP OFF ONLY ALONG THE RD ON THE FOWARD TRI, BACK TRIPS PICK-UPS ONLY AS FROM R41

7.1.1.1 SWANNEVILLE (LUSAKA) EXT 2&3 MAIN TAXI RANK (Origin), KRUGERSDORP PRETORIA STREET MAIN TAXI RANK (Destination) - GPWRDMKJBTS0610(1001HF1001GA00053956)FROM SWANNEVILLE (LUSAKA) MAIN TAXI RANK EXT 2 & 3, TURN RIGHT INTO FIRST AVENUE, PROCEED TO THE T-JUNCTION AND TURN RIGHT INTO R41, TURN LEFT INTO M13, PROCEED TO R28 AND TURN LEFT, TURN RIGHT INTO MONUMENT STREET, TURN RIGHT INTO KRUGER STREET, TURN LEFT INTO COMMISSIONER STREET, TURN RIGHT INTO FOUNTAIN STREET AND ENTER THE KRUGERSDORP PRETORIA STREET MAIN TAXI RANK.

RETURN TRIP

FROM KRUGERSDORP PRETORIA STREET MAIN TAXI RANK, TURN LEFT INTO PRETOIA STREET, TURN RIGHT INTO PARDEKRAAL AVENUE, PROCEED TO M13, TURN RIGHT INTO MAIN REEF RD R41, TURN LEFT INTO FIRST AVE, TURN RIGHT INTO THIRD AVE LEADING TO THE SWANNEVILLE (LUSAKA) MAIN TAXI RANK EXT 2 AND 3

FORWAD PICK UP ALONG THE ROUTE TO KRUGERSDORP, ON RETURN TRIP START PICK UP FROM M13.

7.1.1.1 SWANEVILLE (LUSAKA) TEMPORARY ALLOCATED TAXI RANK AT THE BEGINNING OF SAN PIPER STREET (Origin), LERATONG HOSPITAL MAIN TAXI RANK (Destination) -GPWRDMKJBTS0611(1001HF1001FB00053957)FROM SWANEVILLE (LUSAKA) TEMPORARY ALLOCATED TAXI RANKB AT THE BEGINNING OF SAN PIPER STREET, ENTER SAN PIPER, PASS EXT 12, TURN RIGHT GEBA STREET, TURN RIGHT INTO MAIN REEF RD R41, TURN LEFT INTO ADCOCK, TURN LEFT INTO THE LERATONG HOSPITAL MAIN TAXI RANK

FROM, TURN RIGHT INTO ADCOCK, TURN RIGHT INTO MAIN REEF RD R41, TURN LEFT INTO GEBA TREET, TURN LEFT INTO SAN PIPER AND ENTER THE SWANNEVILLVE (LUSAKA) TEMPORARY ALLOCATED MAIN TAXI RANK AT THE BEGINING

LEFT ONTO SWANEVILLE ROAD VIA EXTENSION 12, TURN RIGHT INTO MAIN REEF ROAD R41, TURN LEFT INTO IMPALA ROAD RANK ON THE LEFT SIDE SAME IN RETURN.

PICK UP ON FORWARD TRIP AND RETURN TRIP ALONG THE ROUTE

7.1.1.1 SWANNEVILLE (LUSAKA) EXT 2&3 MAIN TAXI RANK (Origin), LERATONG HOSPITAL MAIN TAXI RANK (Destination) - GPWRDMKJBTS0612(1001HF1001FB00053958)FROM SWANNEVILLE (LUSAKA) MAIN TAXI RANK EXT 2 & 3 , TURN RIGHT INTO 3RD, TURN LEFT INTO 1ST AVE, TURN RIGHT INTO R41 MAIN REEF RD, PASS EXT12, PROCEED TO LERATONG HOSPITAL, TURN LEFT INTO ADCOCK, TURN LEFT INTO LERATONG HOSPITAL MAIN TAXI RANK RETURN ROUTE.

FROM THE LERATON HOSPITAL MAIN TAXI RANK, TURN RIGHT INTO ADCOCK, TURN RIGHT INTO MAIN REEF R41, PROCEED ALONG R41, TURN LEFT INTO 1ST, TURN RIGHT INTO 3RD AVE AND ENTER ENTER SWANNEVILLE (LUSAKA) MAIN TAXI RANK EXT 2 & 3

FORWARD AND RETURN TRIPS DROP OFFS AND PICK UPS ALONG THE ROUTE

7.1.1.1 SWANEVILLE (LUSAKA) TEMPORARY ALLOCATED TAXI RANK AT THE BEGINNING OF SAN PIPER STREET (Origin), ROODEPOORT AT LAPIES TEMPORARY TAXI RANK IN VAN WYK STREET (Destination) -GPWRDMKJBTS0613(1001HF1001HI10053959)FROM SWANNEVILLE TEMPORARY ALLOCATED TAXI RANK AT THE BEGINNING OF SAN PIPER STREET, PROCEED AND TURN RIGHT INTO GEBA STREET, PASS EXT 12 TURN RIGHT INTO MAIN REEF RD R41, PASS WITPOORTJIE INTO ROODEPOORT, TURN LEFT INTO DURBAN DEEP CROSSING INTO GUSTAV RD, TURN LEFT INTO GOUD, JOIN HADEL STREET, TURN RIGHT INTO PRESIDENT SQUARE STREET, JOIN VAN WYK, ENTER TEMPORARY RANK AT CONER VAN WYK AND GOVERNMENT STREETS.

RETURN

FROM ROODEPOORT AT LAPIES TEMPORARY TAXI RAXI RANK IN VAN WYK STREET TURN RIGHT INTO GOV STREET, TURN RIGHT INTO MARE STREET, TURN LEFT INTO GUSTAV, TURN RIGHT INTO MAIN REEF RD R41, PROCEED ALONG R41, TURN LEFT INTO GEBA STREET, TURN LEFT INTO SAN PIPER AND ENTER SWANNEVILLE TEMPORARY ALLOCATED TAXI RANK AT THE BEGINNING OF SAN PIPER STREET

PICK UPS AND DROP OFFS ON BOTH FORWARD AND RETURN TRIPS ALONG THE ROUTE

7.1.1.1 SWANNEVILLE (LUSAKA) EXT 2&3 MAIN TAXI RANK (Origin), KRUGERSDORP (PRETORIUS STREET) TAXI RANK (Destination) - GPWRDMKJBTS0614(1001HF1000CE00053960)FROM RIETVLEI EXT 1 VIA EXT 2 & 3, TURN RIGHT INTO MAIN REEF ROAD, LEFT INTO K13 TO KRUGERSDORP, PRETORIUS STREET TAXI RANK. SAME IN RETURN

CANCELLED REFER TO ROUTE WRDM0152

7.1.1.1 TSEPISONG LOCATION EXT 1 MAIN TAXI RANK (Origin), BARAGWANATH MAIN TAXI RANK (JOHANNESBURG) (Destination) - GPWRDMKJBTS0615(1001HI1001GE00053962)FROM TSEPISONG LOCATION EXT 1 MAIN TAXI RANK, PROCEED TO EXT 2 MAIN RANK PICK UP POINT, PROCEED INTO IMPALA ROAD RIGHT THROUGH UP TO PROTEA GLEN, TURN LEFT INTO BOULEVARD ROAD, PROCEED TO MDLALOSE ROAD, TURN RIGHT INTO NDABA STREET, TURN LEFT INTO M68, PROCEED RIGHT THROUGH UP TO BARAGWANATH HOSPTAL MAIN TAXI RANK. RETURN USING SAME ROUTE DURING THE TRIPS TO BARAGWANATH HOSPITAL MAIN TAXI RANK THERE IS ONLY OFFLOADING AND PICK-UPS ON RETURN TRIPS ONLY.

7.1.1.1 TSEPISONG LOCATION EXT 1 MAIN TAXI RANK (Origin), JOHANNESBURG (FRAZER STREET) TEMPORARY ALLOCATED STREET (Destination) - GPWRDMKJBTS0616(1001HI1001RY00053963)FROM TSIPISONG LOCATION EXT 1 MAIN TAXI RANK, PROCEED TO EXT 2 MAIN RANK PICK UP POINT, PROCEED AND TURN LEFT INTO TO IMPALA RD, TURN RIGHT INTO MAIN REEF RD, PROCEED PASS ROODEPOORT, PASS ROBERTSVILLE, PASS STORMHILL, PASS HIGH GATE SHOPPING CENTER, PROCEED WITH R41 PASS CRISIS, PAS FORDSBURG, PROCEDD PASS JHB CENTRAL POLICE STATION INTO MARKET STREET, TURN LEFT INTO SOUR STREET PROCEED AND TURN RIGHT INTO BREE STREET, TURN RIGHT INTO FRAZER STREET, ENTER TEMPORARY ALLOCATED TAXI RANK.

RETURN TRIP. TURN RIGHT INTO JEPPE, TURN RIGHT INTO SAUER STREET, STRAIGHT ALONG QUEEN ELIZABERTH BRIDGE, PROCEED AND TURN LEFT INTO WOLMARANS STREET, PROCEED AND TURN RIGHT INTO MI SOUTH, TURN RIGHT INTO M2 WEST ROODEPORT, PROCEED INTO MAIN REEF ROAD. TURN LEFT INTO IMPALA AND RIGHT INTO TSEPISONG LOCATION EXT 2 PICK UP POINT AND PROCEED TO EXT 1 MAIN TAXI RANK.

ON BACKWARD TRIP PICK UP FROM HIGHGATE, FORWARD TRIP ONLY OFFLOAD FROM HIGHGATE TO JHB

7.1.1.1 TSEPISONG LOCATION EXT 1 MAIN TAXI RANK (Origin), LENASIA MAIN TAXI RANK (Destination) -GPWRDMKJBTS0617(1001HI1001HJ00053964)FROM TSEPISONG LOCATION EXT 1 MAIN TAXI RANK, PROCEED TO EXT 2 MAIN RANK PICK UP POINT, ENTER INTO IMPALA ROAD, PROCEED INTO R558, PASS GREEN VILLAGE AND PROTEA GLEN T-JUCTION, TURN LEFT INTO R559, CROSS POTCH ROAD. TURN LEFT INTO R558 TO LENZ/SYFERFONTEIN. PROCEED ON R558 LENS ROAD, CROSS OVER RAIL LINE AND TURN RIGHT INTO LENASIA DRIVE - INTO THE LENASIA STATION MAIN RANK ON THE LEFT. RETURN BACK THE SAME ROUTE

VARIOUS PICK-UPS AND DROP-OFFS ALONG THE ROAD TO AND FROM

3) 17 THORP STREET, WESTONAREA,

Gazette Number: WR30 (18 Apr 2012)

TRANSPORT SERVICES

5) 1 x 14 (Seating)

JOHANNESBURG, 1779 GREATER WESTONARIA

- 1) AOGPGP0110118 2) L E KALI 6412235838084 3
- 4) not available New OL
- 6)
- 7.1.) Proposed List of Routes
- 7 1.1.) Minibus taxi-type service
- 7.1.1.1. BEKKERSDAL MAIN TAXI RANK KHOMO-EA-HLABA (Origin), POORTJIE MAIN TAXI RANK (Destination) -GPWRDMGWTS0516(1000141001H000050380)FROM BEKKERSDAL MAIN RANK KHOMO-EA-HLABA STREET, LOAD, TURN LEFT INTO R28, PROCEED PAST SIMUNYE SETTLEMENT, PROCEED PASS FOUR WAY STOP, PROCEED ALONG R28 TO ENGEN GARAGE, DROP OFF AND PICK UP, THEN PROCEED STRAIGHT ALONG A ROAD LEADING TO VEREENIGING THEN TURN LEFT INTO A ROAD LEADING TO POORTJIE TAXI RANK, DROP OFF AND LOAD AND RETURN THE SAME ROUTE.
- 7.1.1.2. WESTONARIA MAIN TAXI RANK (DAVIES STREET) (Origin), WESTERN AREAS MINE MAIN TAXI RANK (Destination) - GPWRDMGWTS0508(1000141001GV00050381)FROM WESTONARIA DAVIES STREET RANK, LOAD, PROCEED INTO PRESIDENT STREET, PROCEED INTO VAN RIEBECK STREET, PROCEED INTO NEPTUNUS STREET, THEN TURN RIGHT INTO R28, PROCEED AND TURN LEFT INTO N12, THEN TURN RIGHT INTO A PRIVATE ROAD LEADING STRAIGHT TO WESTERN AREAS MINE TAXI RANK, DROP OFF AND LOAD AND RETURN THE SAME ROUTE.
- 7.1.1.3. BEKKERSDAL MAIN TAXI RANK KHOMO-EA-HLABA (Origin), LEEUDOORN MINE TAXI RANK (Destination) -GPWRDMGWTS0533(1000141001GY00050382)FROM BEKKERSDAL MAIN RANK, LOAD, TURN LEFT INTO KHOMO-EA-HLABA STREET, PROCEED AND TURN LEFT INTO R28, THEN TURN RIGHT INTO N12, TURN LEFT INTO PRIVATE ROAD PASSING GLENHARVIE, THEN TURN RIGHT INTO LEEUDORN MINE TAXI RANK, DROP OFF AND LOAD. AND RETURN SAME ROUTE
- 7.1.1.4. BEKKERSDAL MAIN TAXI RANK KHOMO-EA-HLABA (Origin), LIBANON MINE TAXI RANK (Destination) -GPWRDMGWTS0534(1000141001GZ00050383)FROM BEKEKRSDAL MAIN RANK, LOAD, TURN LEFT INTO KHOMO-EA-HLABA STREET, PROCEED AND TURN LEFT INTO R28, TURN RIGHT INTO VANDERBIJL STREET, TURN LEFT AND PROCEED OVER RAILWAY LINE, TURN RIGHT INTO BRIDGES STREET, THEN PROCEED STRAIGHT TO LIBANON MINE TAXI RANK, DROP OFF AND LOAD RETURN USING SAME ROUTE BACK TO BEKKERSDAL
- 7.1.1.5. BEKKERSDAL MAIN TAXI RANK KHOMO-EA-HLABA (Origin), KLOOF MINE TAXI RANK (Destination) -GWRDMGWTS0536(1000141001GX00050384)FROM BEKKERSDAL MAIN RANK, LOAD, TURN LEFT INTO KHOMO-EA-HLABA STREET, PROCEED AND TURN LEFT INTO R28, TURN RIGHT INTO N12, THEN TURN LEFT INTO ROAD PASSING GLENHARVIE, THEN TURN LEFT INTO PRIVATE ROAD LEADING STRAIGHT TO KLOOF MINE TAXI RANK, DROP OFF AND LOAD AND RETURN BACK SAME ROUTE
- 7.1.1.6. BEKKERSDAL MAIN TAXI RANK KHOMO-EA-HLABA (Origin), CARLETONVILLE MAIN TAXI RANK (Destination) -GPWRDMGWTS0535(10001410000M10050385)FROM BEKKERSDAL MAIN RANK, LOAD, TURN LEFT INTO KHOMO-EA-HLABA STREET, PROCEED AND TURN LEFT INTO R28, PROCEED TILL FOUR-WAY STOP (JHB-POTCH), TURN RIGHT INTO N12 WEST, PROCEED AND TURN RIGHT INTO R501, PROCEED UNTIL FOUR-WAY STOP, TURN RIGHT INTO ADNEW STREET, PROCEED OVER RAILWAY LINE INTO AGATE STREET, PROCEED ACROSS ANNAN ROAD, PROCEED INTO ONXY AVENUE, THEN TURN LEFT INTO CARLETONVILLE TAXI RANK, DROP OFF AND LOAD AND BACK THE SAME ROUTE
- 7.1.1.7. BEKKERSDAL MAIN TAXI RANK KHOMO-EA-HLABA (Origin), ELISBURG MINE TAXI RANK (Destination) -GPWRDMGWTS0537(1000141001GW00050386)FROM BEKKERSDAL MAIN RANK, LOAD, TURN LEFT INTO KHOMO-EA-HLABA STREET, PROCEED AND TURN LEFT INTO R28,TURN RIGHT INTO N12, PROCEED STRAIGHT UNTIL TURNING RIGHT INTO ROAD PASSING HILLSHAVEN, TURN LEFT INTO ROAD LEADING TO ELISBURG MINE TAXI RANK, DROP OFF AND LOAD AND RETURN BACK TO BEKKERSDAL PASS WESTONARIA
- 7.1.1.8. BEKKERSDAL MAIN TAXI RANK KHOMO-EA-HLABA (Origin), VENTERSPOST AND TOWNSHIP PICK UP POINT NEXT TO POST OFFICE (Destination) - GPWRDMGWTS0532(1000141001H100050387)FROM BEKKERSDAL MAIN RANK, LOAD, TURN LEFT INTO KHOMO-EA-HLABA STREET, PROCEED STRAIGHT AND PASS THE R28, TURN RIGHT INTO A ROAD LEADING TO VENTERSPOST, PROCEED AND DROP OFF AT STOP SIGN, TURN RIGHT INTO VENTERSPOST PRIVATE ROAD, PROCEED AND ENTER VENTERSPOST TOWNSHIP TEMPORARY TAXI RANK NEXT TO POST OFFICE, DROP OFF AND LOAD. RETURN BACK THE SAME ROUTE

- 7.1.1.9. BEKKERSDAL MAIN TAXI RANK KHOMO-EA-HLABA (Origin), LERATON HOSPITAL TAXI RANK (Destination) -GPWRDMGWTS0531(1000141001H910050388)FROM BEKKERSDAL MAIN RANK, LOAD, TURN LEFT INTO KHOMO-EA-HLABA STREET, TURN LEFT INTO PANYA-PANYA STREET, PROCEED TO THE NORTH WEST EXIT, TURN RIGHT INTO THE ROAD BETWEEN R28 & R558, THEN STRAIGHT AND TURN LEFT INTO R559. THEN STRAIGHT AND PASS A FOURWAY STOP, AND LEFT INTO LERATONG HOSPITAL MAIN TAXI RANK, DROP OFF AND LOAD. AND RETURN SAME ROUTE
- 7.1.1.1 BEKKERSDAL MAIN TAXI RANK KHOMO-EA-HLABA (Origin), LENASIA & BARA MAIN TAXI RANK (STATRADE ROUTE MALL) (Destination) - GPWRDMGWTS0521(1000141001H200050390)FROM BEKKERSDAL MAIN RANK, RIGHT INTO KHOMO-EA-HLABA STREET, LOAD, THEN TURN LEFT INTO R28, THEN TURN LEFT INTO N12 LEADING TO JOHANNESBURG, THEN TURN RIGHT INTO R558 LEADING TO LENASIA, THEN TURN LEFT AND PROCEED OVER THE RAILWAY CROSSING, PROCEED TO MAIN RANK TRADE ROUTE MALL, DROP OFF, THEN BACK TO N12 LEADING TO JOHANNESBURG, THEN TURN LEFT INTO OLD POTCHEFSTROOM ROAD, STRAIGHT, PASS PROTEA GARDENS MALL, DROP OFF, PROCEED TO MOROKA POLICE STATION, DROP OFF ALONG THE ROAD, PROCEED TO PIMVILLE, DROP OFF, PROCEED TO BARAGWANATH TAXI RANK, DROP OFF AND LOAD AND RETURN THE SAME ROUTE.
- 7.1.1.1 BEKKERSDAL MAIN TAXI RANK KHOMO-EA-HLABA (Origin), COOKE 1, 2,3 & DOORNKOP MINE TAXI RANK (Destination) - GPWRDMGWTS0530(1000141001HA10050389)FROM BEKKERSDAL MAIN RANK, LOAD, TURN LEFT INTO KHOMO-EA-HLABA STREET, TURN LEFT INTO PANYA-PANYA STREET, THEN PROCEED TOWARDS THE NORTH-WEST, EXIT INTO THE ROAD BETWEEN R28 & R559, THEN TURN RIGHT INTO COOKE 2 MINE RANK, DROP OFF AND LOAD, PROCEED TO COOKE 3 MINE RANK, DROP OFF AND LOAD,PROCEED TO COOKE 1 MINE RANK, DROP OFF AND LOAD,RETURN BACK TO R559, PROCEED AND TURN LEFT INTO R558, PROCEED AND RETURN THE SAME ROUTE TO BEKKERSDAL
- 7.1.1.1 BEKKERSDAL MAIN TAXI RANK KHOMO-EA-HLABA (Origin), WESTERN AREAS MINE MAIN TAXI RANK (Destination) - GPWRDMGWTS0517(1000141001GV00050391)FROM BEKKERSDAL MAIN RANK KHOMO-EA-HLABA STREET, LOAD,TURN LEFT INTO R28 PROCEED, PROCEED PAST SIMUNYE SETTLEMENT, PROCEED TO FOUR WAY STOP, DROP OFF AND LOAD THEN TURN LEFT INTO N12, THEN TURN RIGHT INTO A PRIVATE ROAD LEADING STRAIGHT TO WESTERN AREAS MINE TAXI RANK, DROP OFF AND LOAD AND RETURN THE SAME ROUTE
- 7.1.1.1 BEKKERSDAL MAIN TAXI RANK KHOMO-EA-HLABA (Origin), WESTONARIA MAIN TAXI RANK (EDWARD STREET) (Destination) - GPWRDMGWTS0505(1000141001GU00050392)FROM BEKKERSDAL MAIN TAXI RANK, LOAD, TURN RIGHT INTO KHOMO-EA-HLABA STREET, PROCEED AND TURN LEFT INTO R28, PROCEED AND TURN RIGHT INTO VAN DER BEIJL STREET. DROP OFF AND PICK UP, PROCEED TO GRINAKER, DROP OFF AND PICK UP, THEN TURN LEFT TO RAILWAY CROSSING, THEN TURN RIGHT INTO INDUSTRIAL AREA INTO DARFCALL STREET, PROCEED AND TURN LEFT INTO EDWARD AVENUE, PROCEED AND TURN RIGHT INTO THE WESTONARIA EDWARD STREET TAXI RANK. DROP OFF AND LOAD.

RETURN THE SAM EROUTE

ALTERNATIVELY: FROM R28, DROP OFF AT REAKAGA ROAD, PROCEED AND TURN BACK INTO EDWARD STREET, PROCEED ON EDWARD AND DROP OFF ALONG THE ROAD, PROCEED UNTIL YOU EBTER THE WESTONARION EDWARD STREET TAXI RANK

RETURN: TURN RIGHT INTO FORBES STREET, TURN LEFT INTO BOTHA STREET, TURN RIGHT INTO EDWARD STREET, AND PROCEED THROUGH THE SAME ROUTE TO BEKKERSDAL MAIN TAXI RANK.

- 7.1.1.1 BEKKERSDAL MAIN TAXI RANK KHOMO-EA-HLABA (Origin), CARLETONVILLE MAIN TAXI RANK (Destination) -GPWRDMGWTS0529(10001410000M10050393)FROM BEKKERSDAL TAXI RANK ON KHOMO-EA-HLABA STREET, LOAD, TURN LEFT INTO R28, PROCEED PAST SIMUNYE SETTLEMENT UNTIL FOURWAY STOP (JOHANNESBURG-POTCHEFSTROOM). TURN RIGHT INTO N12 WEST, PROCEED AND TURN RIGHT INTO R501, PROCEED TO COROBRICK, DROP OFF, PROCEED TO EAST-DRIEFONTEIN ROAD, DROP OFF, PROCEED TO WEST-DRIEFONTEIN ROAD, DROP OFF, PROCEED TO FOURWAY STOP, TURN RIGHT INTO AGNEW ROAD, PROCEED OVER RAILWAY LINE INTO AGATE STREET, PROCEED PASS ANNAN ROAD, THEN TURN INTO ONXY AVENUE, AND THEN TURN LEFT INTO CARLETONVILLE TAXI RANK, DROP OFF AND LOAD AND BACK THE SAME ROUTE
- 7.1.1.1 BEKKERSDAL MAIN TAXI RANK KHOMO-EA-HLABA (Origin), JOHANNESBURG WANDERES MAIN RANK (Destination) - GPWRDMGWTS0524(1000141001H600050394)FROM BEKKERSDAL TAXI RANK, LOAD, PROCEED INTO KHOMO-EA-HLABA STREET, PROCEED PASS BEKKERSDAL WEST CLINIC UNTIL STOP SIGN, TURN RIGHT

INTO R28. AT THE FOUR-WAY STOP, TURN LEFT INTO N12, PROCEED PASS ZUURBEKOM GARAGE, DROP OFF AND PICK UP, PROCEED TO LENZ N12 ROBOT, DROP OFF ALONG THE ROAD, PROCEED PASS THE SOWETO TURN-OFF, PROCEED ON N12, TURN LEFT INTO M2 EAST AND THEN TURN INTO RISSIK STREET. TURN RIGHT INTO BREE STREET AND THEN TURN LEFT INTO WANDERERS STREET, PROCEED AND ENTER WANDERES TAXI RANK. DROP OFF AND LOAD AND BACK THE SAME ROUTE.

- 7.1.1.1 BEKKERSDAL MAIN TAXI RANK KHOMO-EA-HLABA (Origin), MACHAENENG TAXI RANK (Destination) -GPWRDMGWTS0547(1000141001H800050395)FROM BEKKERSDAL TAXI RANK, LOAD, TURN LEFT INTO KHOMO-EA-HLABA STREET, PROCEED AND TURN LEFT INTO R28 TO VEREENIGING, PROCEED AND PASS THE JHB-POTCH FOUR-WAY STOP. PROCEED ON R28 AND TURN LEFT INTO GOLDEN HIGHWAY, AND TURN RIGHT INTO EVATON. COLLECT HAWKERS FROM THE FOLLOWING ADDRESS – 293 AVENDAL RD, 276 BATES ROAD, 293 WEST ROAD, 380 AVONDAL ROAD, 277 AVONDAL RD BACK THE SAME ROUTE
- 7.1.1.1 WESTONARIA MAIN TAXI RANK (FORGES STREET) (Origin), RANDFONTEIN STATION MAIN TAXI RANK (Destination) - GPWRDMGWTS0501(1001GT1001G110050397)FROM WESTONARIA FORBES STREET MAIN TAXI RANK, LOAD, PROCEED INTO FORBES STREET, PROCEED INTO BOTHA STREET, PROCEED TO EDWARD STREET, PROCEED INTO R28, DROP-OFF AND LOAD NEXT TO SEGAETSHO ROAD, PROCEED TO NGQONYELA STREET, DROP -OFF AND PICK UP, PROCEED TO FOUR WAYS STOP, DROP OFF, PROCEED TO RANDFONTEIN MAIN REEF ROAD AND THEN TURN LEFT INTO TWEEDE STREET, TURN RIGHT INTO VILLAGE STREET, DROP OFF, PROCEED TO SUTHERLAND STREET, TURN RIGHT INTO RANDFONTEIN STATION MAIN TAXI RANK, DROP OFF AND LOAD. RETURN THE SAME ROUTE
- 7.1.1.1 BEKKERSDAL MAIN TAXI RANK KHOMO-EA-HLABA (Origin), RANDFONTEIN STATION MAIN TAXI RANK (Destination) - GPWRDMGWTS0525(1000141001G110050398)FROM KHOMO-EA-HLABA STREET, LOAD, TURN RIGHT INTO R28 TO RANDFONTEIN, PROCEED TO PELZVALLEY ROAD, DROP OFF AND PICK UP ALONG THE ROAD, PROCEED TO SEGAETSHO ROAD, DROP OFF AND PICK UP, PROCEED TO NGQONYELA STREET, DROP OFF AND PICK UP, PROCEED TO FOUR WAY STOP, DROP OFF, PROCEED TO RANDFONTEIN MAIN REEF ROAD, TURN LEFT INTO TWEEDE STREET, AND TURN RIGHT INTO VILLAGE STREET, DROP OFF, PROCEED TO SUTHERLAND STREET, TURN LEFT AND ENTER RANDFONTEIN STATION MAIN TAXI RANK, DROP OFF AND LOAD AND RETURN SAME ROUTE.
- 7.1.1.1 WESTONARIA MAIN TAXI RANK (DAVIES STREET) (Origin), LEEUDOORN MINE TAXI RANK (Destination) -GPWRDMGWTS0512(1000VO1001GY00050399)FROM WESTONARIA DAVIES STREET MAIN RANK, LOAD, TURN LEFT INTO PRESIDENT STEIN STREET, PROCEED AND TURN RIGHT INTO VAN BIEBEEK STREET, TURN RIGHT INTO JAN BLIGNAUT ROAD, PROCEED AND JOIN N12 LEADING TO POTCEFSTROOM, THEN TURN LEFT INTO A PRIVATE ROAD, DROP OFF AND LOAD, PROCEED PASS GLENHARVIE, THEN TURN RIGHT INTO A PRIVATE ROAD LEADING TO LEEUDORN MINE TAXI RANK, DROP OFF AND LOAD AND RETURN THE SAME ROUTE
- 7.1.1.2 WESTONARIA MAIN TAXI RANK (DAVIES STREET) (Origin), POORTJIE MAIN TAXI RANK (Destination) -GPWRDMGWTS0515(1000VO1001H000050400)FROM WESTONARIA DAVIES STREET RANK, LOAD, PROCEED INTO PRESIDENT STREET, PROCEED INTO NEPTUNUS STREET, THEN TURN RIGHT INTO R28, PROCEED PASS FOUR WAY STOP, ALONG R28 DROP OFF, PROCEED TO ENGEN GARAGE DROP OFF AND PICK UP, PROCEED TO JACHFONTEIN, DROP OFF AND PICK UP, PROCEED AND TURN LEFT INTO A ROAD LEADING TO POORTJIE MAIN RANK, DROP OFF AND LOAD AND RETURN THE SAME ROUTE
- 7.1.1.2 BEKKERSDAL MAIN TAXI RANK KHOMO-EA-HLABA (Origin), WESTERN AREAS MINE MAIN TAXI RANK (Destination) - GPWRDMGWTS0538(1000VO1001GV00050401)FROM BEKKERSDAL MAIN TAXI RANK, LOAD, TURN LEFT INTO KHOMO-EA-HLABA STREET, TURN LEFT INTO R28, PROCEED PAST SIMUNYE SETTLEMENT, TURN LEFT INTO N12, THEN TURN RIGHT INTO PRIVATE ROAD LEADING TO WESTERN AREAS MINE TAXI RANK, DROP OFF AND LOAD. AND RETURN THE SAME ROUTE
- 7.1.1.2 WESTONARIA MAIN TAXI RANK (DAVIES STREET) (Origin), ELISBURG MINE TAXI RANK (Destination) -GPWRDMGWTS0509(1000VO1001GW00050402)FROM WESTONARIA DAVIES STREET RANK, LOAD, PROCEED INTO PRESIDENT STREET, PROCEED INTO VAN RIEBEECK STREET, PROCEED INTO NEPTUNUS STREET, THEN TURN RIGHT INTO R28, PROCEED PASS FOUR WAY STOP, DROP OFF AND PICK UP ALONG R28, PROCEED INTO R28 ROAD LEADING TO VEREENIGING, THEN TURN RIGHT INTO A PRIVATE ROAD PASSING HILLSHAVEN, DROP OFF AND PICK UP, THEN PROCEED INTO D1520 ROAD, TURN LEFT INTO A PRIVATE ROAD LEADING TO ELISBURG MINE TAXI RANK. DROP OFF AND LOAD AND RETURN THE SAME ROUTE.
- 7.1.1.2 WESTONARIA MAIN TAXI RANK (DAVIES STREET) (Origin), LENASIA & BARA STATION MAIN TAXI RANK (TRADE ROUTE MALL) (Destination) GPWRDMGWTS0522(1000VO1001H300050403)FROM WESTONARIA DAVIES

STREET RANK, LOAD, PROCEED INTO PRESIDENT STREET, PROCEED INTO VAN RIEBEECK STREET, PROCEED INTO NEPUTUNUS STREET, TURN RIGHT INTO R28, THEN LEFT INTO N12, PROCEED TO ZUURBEKOM GARAGE, DROP OFF AND LOAD, PROCEED INTO R558, LEADING TO LENASIA, PROCEED OVER THE RAILWAY CROSSING, PROCEED TO TRADE ROUTE MALL MAIN RANK, DROP OFF BACK, RETURN BACK TO N12 LEADING TO JOHANNESBURG, THEN TURN LEFT INTO OLD POTCHEFSTROOM ROAD, PROCEED TO PROTEA GARDEN MALL, DROP OFF, PROCEED TO MOROKA POLICE STATION, DROP OFF ALONG THE ROAD, PROCEED TO PROTEA DROP OFF ALONG THE ROAD, PROCEED TO BARAGWANATH TAXI RANK, DROP OFF AND LOAD.

AND RETURN THE SAME ROUTE

- 7.1.1.2 WESTONARIA MAIN TAXI RANK (DAVIES STREET) (Origin), KLOOF MINE TAXI RANK (Destination) -GPWRDMGWTS0510(1000VO1001GX00050404)FROM WESTONARIA DAVIES STREET TAXI RANK, LOAD, TURN LEFT INTO PRESIDENT STYN STREET, TURN RIGHT INTO VAN RIEBEECK STREET, TURN RIGHT INTO JAN BLIGNAUT STREET, THEN TURN RIGHT INTO N12 LEADING TO POTCHEFSTROOM, THEN TURN LEFT INTO A PRIVATE ROAD, DROP OFF AND PICK UP, TURN LEFT INTO BURNSKLOOF DRIVE, DROP OFF NEXT TO TOTAL GARAGE, PROCEED AND TURN LEFT INTO WATERKLOOF STREET, PROCEED PASS FOURWAY STOP, TURN RIGHT INTO BLOMSKLOOF DRIVE, PROCEED AND DROP OFF AND PICK UP AT SPAR, PROCEED AND TURN RIGHT INTO DE VILLIERSKLOOF STREET, DROP OFF, PROCEED AND TURN LEFT INTO PROTEA AVENUE, DROP OFF, TURN BACK AT PINE STREET AND RETURN ALONG PROTEA AVENUE, TURN LEFT INTO GLENHARVIE ROAD, PROCEED PASS KLOOF MINE MAIN OFFICES, PROCEED AND TURN LEFT NEXT TO THE KLOOF OLD POST OFFICES, PROCEED AND TURN RIGHT INTO THE MINE MAIN GATE, PROCEED INTO THE MINE TAXI RANK, DROP OFF AND LOAD.RETURN THE SAME ROUTE
- 7.1.1.2 WESTONARIA MAIN TAXI RANK (EDWARD STREET) (Origin), COOKE 3 MINE TAXI RANK (Destination) -GPWRDMGWTS0527(1001GU1001HB10050405)FROM WESTONARIA EDWARD STREET MAIN TAXI RANK, LOAD, TURN RIGHT FORBES STREET, PROCEED AND TURN LEFT INTO VAN REEBIEK STREET, TURN LEFT INTO NEPTUNUS STREET, TURN RIGHT INTO R28, TURN LEFT INTO N12, PROCEED PASS SIMUNYE EXT 4, TURN LEFT INTO COOK SECTION PRIVATE RD, PROCEED ACROSS RAILWAY LINE, PROCEED AND ENTER COOK 3 MINE TAXI RANK, DROP OFF AND LOAD. RETURN THE SAME ROUTE
- 7.1.1.2 WESTONARIA MAIN TAXI RANK (DAVIES STREET) (Origin), VENTERSPOST AND TOWNSHIP PICK UP POINT NEXT TO POST OFFICE (Destination) - GPWRDMGWTS0520(1001GU1001H100050406)FROM WESTONARIA FORBES RANK, LOAD, TURN LEFT INTO FORBES STREET, THEN LEFT INTO CONDRINGTON STREET, THEN RIGHT OVER THE RAILWAY CROSSING, PROCEED AND TURN LEFT INTO VANDERBIJL STREET, PROCEED STRAIGHT TO VENTERPOST MINE, DROP OFF AND LOAD, THEN PROCEED TO VENTERPOST TOWNSHIP, DROP OFF AND LOAD. AND RETURN THE SAME ROUTE.
- 7.1.1.2 WESTONARIA MAIN TAXI RANK (DAVIES STREET) (Origin), RANDFONTEIN STATION MAIN TAXI RANK (Destination) - GPWRDMGWTS0526(1001GT1001G110050407)FROM FORBES STREET TAXI RANK, LOAD, PROCEED INTO FORBES STREET, PROCEED INTO BOTHA STREET, PROCEED UP TO EDWARDS STREET, TURN RIGHT INTO R28, PROCEED TO PEZVALLEY ROAD, DROP OFF, PROCEED TO SEGAETSHO ROAD DROP OFF, PROCEED TO NGQONYELA STREET, DROP OFF, PROCEED TO FOUR-WAY STOP, DROP OFF, PROCEED TO MAIN REEF ROAD IN RANDFONTEIN, TURN LEFT INTO TWEEDE STREET, TURN RIGHT INTO VILLAGE STREET, DROP OFF, PROCEED TO SUTHERLAND STREET, TURN LEFT INTO RANDFONTEIN STATION TAXI RANK, DROP OFF AND LOAD AND RETURN THE SAME ROUTE.
- 7.1.1.2 BEKKERSDAL MAIN TAXI RANK KHOMO-EA-HLABA (Origin), LEEUDOORN MINE TAXI RANK (Destination) -GPWRDMGWTS0511(1001H51001GY00051613)FROM BEKKERSDAL MAIN TAXI RANK, LOAD, TURN RIGHT INTO KHOMO-EA-HLABA STREET, PROCEED TO R28 ROAD, TURN LEFT INTO R28, THEN TURN RIGHT INTO N12, LEADING TO POTCHEFSTROOM, THEN TURN LEFT INTO A PRIVATE ROAD, DROP OFF AND LOAD, PROCEED PASS GLENHARVIE, THEN TURN RIGHT INTO A PRIVATE ROAD LEADING TO LEEUDORN MINE TAXI RANK DROP OFF AND LOAD AND RETURN THE SAME ROUTE.
- 7.1.1.2 WESTONARIA MAIN TAXI RANK (DAVIES STREET) (Origin), LIBANON MINE TAXI RANK (Destination) -GPWRDMGWTS0514(1000VO1001GZ00051614)FROM WESTONARIA DAVIES STREET TAXI RANK, LOAD, TURN LEFT INTO PRESIDENT STYN STREET, TURN RIGHT INTO BOTHA STREET WHICH JOINS BRIDGES STREET, THEN PROCEED STRAIGHT TO LIBANON MINE TAXI RANK. DROP OFF AND LOAD. AND RETURN THE SAME ROUTE
- 7.1.1.3 WESTONARIA MAIN TAXI RANK (DAVIES STREET) (Origin), CARLETONVILLE MAIN TAXI RANK (Destination) -GPWRDMGWTS0528(1000VO10000M10051617)FROM DAVIES STREET TAXI RANK, LOAD, PROCEED INTO ALLEN STREET, TURN RIGHT INTO BOTHA STREET, TURN LEFT INTO LIBANON GOLD MINE PRIVATE ROAD, THEN TURN RIGHT INTO N12 (JOHANNESBURG-POTCHEFSTROOM ROAD), THEN TURN RIGHT INTO R501, PROCEED PASS COROBRICK, DROP OFF, PROCEED TO EAST-DRIEFONTEIN ROAD, DROP OFF, PROCEED TO

WEST-DRIEFONTEIN ROAD, DROP OFF, PROCEED TO FOUR WAY STOP, TURN INTO AGNEW STREET, PROCEED OVER RAILWAY LINE INTO AGATE STREET, PROCEED PASS ANNAN ROAD, THEN TURN INTO ONYX AVENUE, THEN TURN LEFT INTO CARLETONVILLE TAXI RANK, DROP OFF AND LOAD. AND BACK SAME ROUTE.

- 7.1.1.3 BEKKERSDAL MAIN TAXI RANK KHOMO-EA-HLABA (Origin), LIBANON MINE TAXI RANK (Destination) -GPWRDMGWTS0513(1001H51001GZ00050376)FROM BEKEKRSDAL MAIN RANK, LOAD, TURN LEFT INTO KHOMO-EA-HLABA STREET, PROCEED TO R28 ROAD,TURN LEFT INTO R28, TURN RIGHT INTO VANDERBIJL STREET, TURN LEFT AND PROCEED OVER THE RAIL-WAY CROSSING,THEN TURN RIGHT AND LEFT THEN PROCEED STRAIGHT AND TURN RIGHT INTO BRIDGES STREET, PROCEED STRAIGHT TO LIBANON MINE TAXI RANK, DROP OFF AND LOAD RETURN USING SAME ROUTE BACK TO BEKKERSDAL
- 7.1.1.3 BEKKERSDAL MAIN TAXI RANK KHOMO-EA-HLABA (Origin), POORTJIE MAIN TAXI RANK (Destination) -GWRDMGWTS0539(1001H51001H000050377)FROM BEKKERSDAL KHOMO-EA-HLABA TAXI RANK, LOAD, TURN LEFT INTO KHOMO-EA-HLABA STREET, PROCEED AND TURN LEFT INTO R28, PROCEED PASS FOURWAY STOP (JHB-POTCH), PROCEED ON R28 AND ENTER POORTJIE MAIN TAXI RANK, DROP OFF AND LOAD AND BACK USING SAME ROUTE TO BEKKERSDAL VIA WESTONARIA
- 7.1.1.3 BEKKERSDAL MAIN TAXI RANK KHOMO-EA-HLABA (Origin), KLOOF MINE TAXI RANK (Destination) -GPWRDMGWTS0519(1001H51001GX00050378)FROM BEKKERSDAL MAIN RANK INTO KHOMO-EA-HLABA STREET, LOAD, TURN LEFT INTO R28, PROCEED PAST SIMUNYE SETTLEMENT INTO FOURWAY STOP, THEN TURN RIGHT INTO N12, PROCEED TILL PROTEA, DROP OFF AND LOAD ALONG THE ROAD, PROCEED TILL LIBANON PRIVATE ROAD, DROP OFF AND PICK UP ALONG THE ROAD, PROCEED AND TURN LEFT INTO GLENHARVIE PRIVATE ROAD, PROCEED AND TURN LEFT INTO BARNSKLOOF DRIVE, DROP OFF AND PICK UP NEXT TO TOTAL GARAGE, PROCEED AND DROP OFF ALONG THE ROAD TILL STOP SIGN, THEN TURN LEFT INTO WATERSKLOOF STREET, PROCEED PASSING FOUR-WAY STOP, TURN RIGHT INTO BLOMSKLOOF STREET, DROP OFF AND PICK UP AT SPAR, PROCEED AND TURN RIGHT INTO DEVILIERS KLOOF STREET, DROP OFF AND PICK UP TILL T-JUNCTION, TURN LEFT INTO PROTEA STREET, PROCEED AND DROP OFF/PICK UP TILL PINE STREET AND RETURN THE SAME ROUTE, TURN LEFT INTO GLENHARVIE/KLOOF PRIVATE ROAD, PROCEED PASS KLOOF MINE OFFICES, DROP OFF AND PICK UP ALONG THE ROAD, PROCEED TO THREE WAY STOP AND TURN LEFT INTO KLOOF MINE TAXI RANK, DROP OFF AND LOAD AND BACK THE SAME ROUTE.
- 7.1.1.3 BEKKERSDAL MAIN TAXI RANK KHOMO-EA-HLABA (Origin), ELISBURG MINE TAXI RANK (Destination) -GPWRDMGWTS0518(1000141001GW00050379)FROM BEKKERSDAL MAIN RANK INTO KHOMO-EA-HLABA STREET, LOAD; PROCEED TO R28 ROAD, TURN LEFT INTO R28, THEN PROCEED STRAIGHT AND CROSS THE FOUR WAY STOP, DROP OFF AND PICK UP, THEN TURN RIGHT INTO A ROAD WHICH PASSES HILLSHAVEN, THEN TURN LEFT INTO A ROAD LEADING TOWARD THE MINE AND TURN LEFT INTO A PRIVATE MINE ROAD LEADING TO ELISBURG MINE RANK AND RETURN THE SAME ROUTE

1) AOGPGP0110126 2) BS MPA 8	NZA 6809065085084	, ,	WESTONARIA, WESTONARIA, 1780 STONARIA TRANSPORT SERVICES
 4) not available New OL 6) 		5) 1 x 14 (Seating) Gazette Number:	WR30 (18 Apr 2012)
-)			

- 7.1.) Proposed List of Routes
- 7.1.1.) Minibus taxi-type service
- 7.1.1.1. BEKKERSDAL MAIN TAXI RANK KHOMO-EA-HLABA (Origin), KLOOF MINE TAXI RANK (Destination) -GPWRDMGWTS0519(1001H51001GX00050378)FROM BEKKERSDAL MAIN RANK INTO KHOMO-EA-HLABA STREET, LOAD, TURN LEFT INTO R28, PROCEED PAST SIMUNYE SETTLEMENT INTO FOURWAY STOP, THEN TURN RIGHT INTO N12, PROCEED TILL PROTEA, DROP OFF AND LOAD ALONG THE ROAD, PROCEED TILL LIBANON PRIVATE ROAD, DROP OFF AND PICK UP ALONG THE ROAD, PROCEED AND TURN LEFT INTO GLENHARVIE PRIVATE ROAD, PROCEED AND TURN LEFT INTO BARNSKLOOF DRIVE, DROP OFF AND PICK UP NEXT TO TOTAL GARAGE, PROCEED AND DROP OFF ALONG THE ROAD TILL STOP SIGN, THEN TURN LEFT INTO WATERSKLOOF STREET, PROCEED PASSING FOUR-WAY STOP, TURN RIGHT INTO BLOMSKLOOF STREET, DROP OFF AND PICK UP AT SPAR, PROCEED AND TURN RIGHT INTO DEVILLIERS KLOOF STREET, DROP OFF AND PICK UP TILL T-JUNCTION, TURN LEFT INTO PROTEA STREET, PROCEED AND DROP OFF/PICK UP TILL PINE STREET AND RETURN THE SAME ROUTE, TURN LEFT INTO GLENHARVIE/KLOOF PRIVATE ROAD, PROCEED PASS KLOOF MINE OFFICES, DROP OFF AND PICK UP ALONG THE ROAD, PROCEED TO THREE WAY STOP AND TURN LEFT INTO KLOOF MINE TAXI RANK, DROP OFF AND LOAD AND BACK THE SAME

ROUTE.

- 7.1.1.2. BEKKERSDAL MAIN TAXI RANK KHOMO-EA-HLABA (Origin), ELISBURG MINE TAXI RANK (Destination) -GPWRDMGWTS0518(1000141001GW00050379)FROM BEKKERSDAL MAIN RANK INTO KHOMO-EA-HLABA STREET, LOAD; PROCEED TO R28 ROAD, TURN LEFT INTO R28, THEN PROCEED STRAIGHT AND CROSS THE FOUR WAY STOP, DROP OFF AND PICK UP, THEN TURN RIGHT INTO A ROAD WHICH PASSES HILLSHAVEN, THEN TURN LEFT INTO A ROAD LEADING TOWARD THE MINE AND TURN LEFT INTO A PRIVATE MINE ROAD LEADING TO ELISBURG MINE RANK AND RETURN THE SAME ROUTE
- 7.1.1.3. BEKKERSDAL MAIN TAXI RANK KHOMO-EA-HLABA (Origin), LIBANON MINE TAXI RANK (Destination) -GPWRDMGWTS0513(1001H51001GZ00050376)FROM BEKEKRSDAL MAIN RANK, LOAD, TURN LEFT INTO KHOMO-EA-HLABA STREET, PROCEED TO R28 ROAD,TURN LEFT INTO R28, TURN RIGHT INTO VANDERBIJL STREET, TURN LEFT AND PROCEED OVER THE RAIL-WAY CROSSING,THEN TURN RIGHT AND LEFT THEN PROCEED STRAIGHT AND TURN RIGHT INTO BRIDGES STREET, PROCEED STRAIGHT TO LIBANON MINE TAXI RANK, DROP OFF AND LOAD RETURN USING SAME ROUTE BACK TO BEKKERSDAL
- 7.1.1.4. BEKKERSDAL MAIN TAXI RANK KHOMO-EA-HLABA (Origin), POORTJIE MAIN TAXI RANK (Destination) -GWRDMGWTS0539(1001H51001H000050377)FROM BEKKERSDAL KHOMO-EA-HLABA TAXI RANK, LOAD, TURN LEFT INTO KHOMO-EA-HLABA STREET, PROCEED AND TURN LEFT INTO R28, PROCEED PASS FOURWAY STOP (JHB-POTCH), PROCEED ON R28 AND ENTER POORTJIE MAIN TAXI RANK, DROP OFF AND LOAD AND BACK USING SAME ROUTE TO BEKKERSDAL VIA WESTONARIA
- 7.1.1.5. WESTONARIA MAIN TAXI RANK (DAVIES STREET) (Origin), CARLETONVILLE MAIN TAXI RANK (Destination) -GPWRDMGWTS0528(1000VO10000M10051617)FROM DAVIES STREET TAXI RANK, LOAD, PROCEED INTO ALLEN STREET, TURN RIGHT INTO BOTHA STREET, TURN LEFT INTO LIBANON GOLD MINE PRIVATE ROAD, THEN TURN RIGHT INTO N12 (JOHANNESBURG-POTCHEFSTROOM ROAD), THEN TURN RIGHT INTO R501, PROCEED PASS COROBRICK, DROP OFF, PROCEED TO EAST-DRIEFONTEIN ROAD, DROP OFF, PROCEED TO WEST-DRIEFONTEIN ROAD, DROP OFF, PROCEED TO FOUR WAY STOP, TURN INTO AGNEW STREET, PROCEED OVER RAILWAY LINE INTO AGATE STREET,PROCEED PASS ANNAN ROAD, THEN TURN INTO ONYX AVENUE, THEN TURN LEFT INTO CARLETONVILLE TAXI RANK, DROP OFF AND LOAD. AND BACK SAME ROUTE.
- 7.1.1.6. WESTONARIA MAIN TAXI RANK (DAVIES STREET) (Origin), LIBANON MINE TAXI RANK (Destination) -GPWRDMGWTS0514(1000VO1001GZ00051614)FROM WESTONARIA DAVIES STREET TAXI RANK, LOAD, TURN LEFT INTO PRESIDENT STYN STREET, TURN RIGHT INTO BOTHA STREET WHICH JOINS BRIDGES STREET, THEN PROCEED STRAIGHT TO LIBANON MINE TAXI RANK. DROP OFF AND LOAD. AND RETURN THE SAME ROUTE
- 7.1.1.7. BEKKERSDAL MAIN TAXI RANK KHOMO-EA-HLABA (Origin), LEEUDOORN MINE TAXI RANK (Destination) -GPWRDMGWTS0511(1001H51001GY00051613)FROM BEKKERSDAL MAIN TAXI RANK, LOAD, TURN RIGHT INTO KHOMO-EA-HLABA STREET, PROCEED TO R28 ROAD, TURN LEFT INTO R28, THEN TURN RIGHT INTO N12, LEADING TO POTCHEFSTROOM, THEN TURN LEFT INTO A PRIVATE ROAD, DROP OFF AND LOAD, PROCEED PASS GLENHARVIE, THEN TURN RIGHT INTO A PRIVATE ROAD LEADING TO LEEUDORN MINE TAXI RANK DROP OFF AND LOAD AND RETURN THE SAME ROUTE.
- 7.1.1.8. WESTONARIA MAIN TAXI RANK (DAVIES STREET) (Origin), VENTERSPOST AND TOWNSHIP PICK UP POINT NEXT TO POST OFFICE (Destination) - GPWRDMGWTS0520(1001GU1001H100050406)FROM WESTONARIA FORBES RANK, LOAD, TURN LEFT INTO FORBES STREET, THEN LEFT INTO CONDRINGTON STREET, THEN RIGHT OVER THE RAILWAY CROSSING, PROCEED AND TURN LEFT INTO VANDERBIJL STREET, PROCEED STRAIGHT TO VENTERPOST MINE, DROP OFF AND LOAD, THEN PROCEED TO VENTERPOST TOWNSHIP, DROP OFF AND LOAD. AND RETURN THE SAME ROUTE.
- 7.1.1.9. WESTONARIA MAIN TAXI RANK (DAVIES STREET) (Origin), RANDFONTEIN STATION MAIN TAXI RANK (Destination) - GPWRDMGWTS0526(1001GT1001G110050407)FROM FORBES STREET TAXI RANK, LOAD, PROCEED INTO FORBES STREET, PROCEED INTO BOTHA STREET, PROCEED UP TO EDWARDS STREET, TURN RIGHT INTO R28, PROCEED TO PEZVALLEY ROAD, DROP OFF, PROCEED TO SEGAETSHO ROAD DROP OFF, PROCEED TO NGQONYELA STREET, DROP OFF, PROCEED TO FOUR-WAY STOP, DROP OFF, PROCEED TO MAIN REEF ROAD IN RANDFONTEIN, TURN LEFT INTO TWEEDE STREET, TURN RIGHT INTO VILLAGE STREET, DROP OFF, PROCEED TO SUTHERLAND STREET, TURN LEFT INTO RANDFONTEIN STATION TAXI RANK, DROP OFF AND LOAD AND RETURN THE SAME ROUTE.

- 7.1.1.1 WESTONARIA MAIN TAXI RANK (DAVIES STREET) (Origin), KLOOF MINE TAXI RANK (Destination) -GPWRDMGWTS0510(1000VO1001GX00050404)FROM WESTONARIA DAVIES STREET TAXI RANK, LOAD, TURN LEFT INTO PRESIDENT STYN STREET, TURN RIGHT INTO VAN RIEBEECK STREET, TURN RIGHT INTO JAN BLIGNAUT STREET, THEN TURN RIGHT INTO N12 LEADING TO POTCHEFSTROOM, THEN TURN LEFT INTO A PRIVATE ROAD, DROP OFF AND PICK UP, TURN LEFT INTO BURNSKLOOF DRIVE, DROP OFF NEXT TO TOTAL GARAGE, PROCEED AND TURN LEFT INTO WATERKLOOF STREET, PROCEED PASS FOURWAY STOP, TURN RIGHT INTO BLOMSKLOOF DRIVE, PROCEED AND DROP OFF AND PICK UP AT SPAR, PROCEED AND TURN RIGHT INTO DE VILLIERSKLOOF STREET, DROP OFF, PROCEED AND TURN LEFT INTO PROTEA AVENUE, DROP OFF, TURN BACK AT PINE STREET AND RETURN ALONG PROTEA AVENUE, TURN LEFT INTO GLENHARVIE ROAD, PROCEED PASS KLOOF MINE MAIN OFFICES, PROCEED AND TURN LEFT NEXT TO THE KLOOF OLD POST OFFICES. PROCEED AND TURN RIGHT INTO THE MINE MAIN GATE. PROCEED INTO THE MINE TAXI RANK, DROP OFF AND LOAD RETURN THE SAME ROUTE
- 7.1.1.1 WESTONARIA MAIN TAXI RANK (EDWARD STREET) (Origin), COOKE 3 MINE TAXI RANK (Destination) -GPWRDMGWTS0527(1001GU1001HB10050405)FROM WESTONARIA EDWARD STREET MAIN TAXI RANK, LOAD, TURN RIGHT FORBES STREET, PROCEED AND TURN LEFT INTO VAN REEBIEK STREET, TURN LEFT INTO NEPTUNUS STREET, TURN RIGHT INTO R28, TURN LEFT INTO N12, PROCEED PASS SIMUNYE EXT 4, TURN LEFT INTO COOK SECTION PRIVATE RD, PROCEED ACROSS RAILWAY LINE, PROCEED AND ENTER COOK 3 MINE TAXI RANK, DROP OFF AND LOAD. RETURN THE SAME ROUTE
- 7.1.1.1 WESTONARIA MAIN TAXI RANK (DAVIES STREET) (Origin), ELISBURG MINE TAXI RANK (Destination) -GPWRDMGWTS0509(1000VO1001GW00050402)FROM WESTONARIA DAVIES STREET RANK, LOAD, PROCEED INTO PRESIDENT STREET, PROCEED INTO VAN RIEBEECK STREET, PROCEED INTO NEPTUNUS STREET, THEN TURN RIGHT INTO R28, PROCEED PASS FOUR WAY STOP, DROP OFF AND PICK UP ALONG R28, PROCEED INTO R28 ROAD LEADING TO VEREENIGING, THEN TURN RIGHT INTO A PRIVATE ROAD PASSING HILLSHAVEN, DROP OFF AND PICK UP, THEN PROCEED INTO D1520 ROAD, TURN LEFT INTO A PRIVATE ROAD LEADING TO ELISBURG MINE TAXI RANK. DROP OFF AND LOAD AND RETURN THE SAME ROUTE.
- 7.1.1.1 WESTONARIA MAIN TAXI RANK (DAVIES STREET) (Origin), LENASIA & BARA STATION MAIN TAXI RANK (TRADE ROUTE MALL) (Destination) - GPWRDMGWTS0522(1000VO1001H300050403)FROM WESTONARIA DAVIES STREET RANK, LOAD. PRÓCEED INTO PRESIDENT STREET, PROCEED INTO VAN RIEBEECK STREET. PROCEED INTO NEPUTUNUS STREET, TURN RIGHT INTO R28, THEN LEFT INTO N12, PROCEED TO ZUURBEKOM GARAGE, DROP OFF AND LOAD, PROCEED INTO R558, LEADING TO LENASIA, PROCEED OVER THE RAILWAY CROSSING, PROCEED TO TRADE ROUTE MALL MAIN RANK, DROP OFF BACK, RETURN BACK TO N12 LEADING TO JOHANNESBURG, THEN TURN LEFT INTO OLD POTCHEFSTROOM ROAD, PROCEED TO PROTEA GARDEN MALL, DROP OFF, PROCEED TO MOROKA POLICE STATION, DROP OFF ALONG THE ROAD. PROCEED TO PIMVILLE, DROP OFF ALONG THE ROAD, PROCEED TO BARAGWANATH TAXI RANK, DROP OFF AND LOAD

AND RETURN THE SAME ROUTE

- 7.1.1.1 WESTONARIA MAIN TAXI RANK (DAVIES STREET) (Origin), POORTJIE MAIN TAXI RANK (Destination) -GPWRDMGWTS0515(1000VO1001H000050400)FROM WESTONARIA DAVIES STREET RANK, LOAD, PROCEED INTO PRESIDENT STREET, PROCEED INTO NEPTUNUS STREET, THEN TURN RIGHT INTO R28, PROCEED PASS FOUR WAY STOP, ALONG R28 DROP OFF, PROCEED TO ENGEN GARAGE DROP OFF AND PICK UP. PROCEED TO JACHFONTEIN, DROP OFF AND PICK UP, PROCEED AND TURN LEFT INTO A ROAD LEADING TO POORTJIE MAIN RANK, DROP OFF AND LOAD AND RETURN THE SAME ROUTE
- 7.1.1.1 BEKKERSDAL MAIN TAXI RANK KHOMO-EA-HLABA (Origin), WESTERN AREAS MINE MAIN TAXI RANK (Destination) - GPWRDMGWTS0538(1000VO1001GV00050401)FROM BEKKERSDAL MAIN TAXI RANK, LOAD, TURN LEFT INTO KHOMO-EA-HLABA STREET. TURN LEFT INTO R28, PROCEED PAST SIMUNYE SETTLEMENT. TURN LEFT INTO N12, THEN TURN RIGHT INTO PRIVATE ROAD LEADING TO WESTERN AREAS MINE TAXI RANK, DROP OFF AND LOAD AND RETURN THE SAME ROUTE
- 7.1.1.1 BEKKERSDAL MAIN TAXI RANK KHOMO-EA-HLABA (Origin), RANDFONTEIN STATION MAIN TAXI RANK (Destination) - GPWRDMGWTS0525(1000141001G110050398)FROM KHOMO-EA-HLABA STREET, LOAD, TURN RIGHT INTO R28 TO RANDFONTEIN. PROCEED TO PELZVALLEY ROAD, DROP OFF AND PICK UP ALONG THE ROAD, PROCEED TO SEGAETSHO ROAD, DROP OFF AND PICK UP, PROCEED TO NGOONYELA STREET, DROP OFF AND PICK UP, PROCEED TO FOUR WAY STOP, DROP OFF, PROCEED TO RANDFONTEIN MAIN REEF ROAD, TURN LEFT INTO TWEEDE STREET, AND TURN RIGHT INTO VILLAGE STREET, DROP OFF, PROCEED TO SUTHERLAND STREET, TURN LEFT AND ENTER RANDFONTEIN STATION MAIN TAXI RANK, DROP OFF AND LOAD AND RETURN SAME ROUTE.

- 7.1.1.1 WESTONARIA MAIN TAXI RANK (DAVIES STREET) (Origin), LEEUDOORN MINE TAXI RANK (Destination) -GPWRDMGWTS0512(1000VO1001GY00050399)FROM WESTONARIA DAVIES STREET MAIN RANK, LOAD, TURN LEFT INTO PRESIDENT STEIN STREET, PROCEED AND TURN RIGHT INTO VAN BIEBEEK STREET, TURN RIGHT INTO JAN BLIGNAUT ROAD, PROCEED AND JOIN N12 LEADING TO POTCEFSTROOM, THEN TURN LEFT INTO A PRIVATE ROAD, DROP OFF AND LOAD, PROCEED PASS GLENHARVIE, THEN TURN RIGHT INTO A PRIVATE ROAD LEADING TO LEEUDORN MINE TAXI RANK, DROP OFF AND LOAD AND RETURN THE SAME ROUTE
- 7.1.1.1 BEKKERSDAL MAIN TAXI RANK KHOMO-EA-HLABA (Origin), MACHAENENG TAXI RANK (Destination) -GPWRDMGWTS0547(1000141001H800050395)FROM BEKKERSDAL TAXI RANK, LOAD, TURN LEFT INTO KHOMO-EA-HLABA STREET, PROCEED AND TURN LEFT INTO R28 TO VEREENIGING, PROCEED AND PASS THE JHB-POTCH FOUR-WAY STOP. PROCEED ON R28 AND TURN LEFT INTO GOLDEN HIGHWAY, AND TURN RIGHT INTO EVATON. COLLECT HAWKERS FROM THE FOLLOWING ADDRESS – 293 AVENDAL RD, 276 BATES ROAD, 293 WEST ROAD, 380 AVONDAL ROAD, 277 AVONDAL RD BACK THE SAME ROUTE
- 7.1.1.1 WESTONARIA MAIN TAXI RANK (FORGES STREET) (Origin), RANDFONTEIN STATION MAIN TAXI RANK (Destination) - GPWRDMGWTS0501(1001GT1001G110050397)FROM WESTONARIA FORBES STREET MAIN TAXI RANK, LOAD, PROCEED INTO FORBES STREET, PROCEED INTO BOTHA STREET, PROCEED TO EDWARD STREET, PROCEED INTO R28, DROP-OFF AND LOAD NEXT TO SEGAETSHO ROAD, PROCEED TO NGQONYELA STREET, DROP -OFF AND PICK UP, PROCEED TO FOUR WAYS STOP, DROP OFF, PROCEED TO RANDFONTEIN MAIN REEF ROAD AND THEN TURN LEFT INTO TWEEDE STREET, TURN RIGHT INTO VILLAGE STREET, DROP OFF, PROCEED TO SUTHERLAND STREET, TURN RIGHT INTO RANDFONTEIN STATION MAIN TAXI RANK, DROP OFF AND LOAD. RETURN THE SAME ROUTE
- 7.1.1.2 BEKKERSDAL MAIN TAXI RANK KHOMO-EA-HLABA (Origin), CARLETONVILLE MAIN TAXI RANK (Destination) -GPWRDMGWTS0529(10001410000M10050393)FROM BEKKERSDAL TAXI RANK ON KHOMO-EA-HLABA STREET, LOAD, TURN LEFT INTO R28, PROCEED PAST SIMUNYE SETTLEMENT UNTIL FOURWAY STOP (JOHANNESBURG-POTCHEFSTROOM). TURN RIGHT INTO N12 WEST, PROCEED AND TURN RIGHT INTO R501, PROCEED TO COROBRICK, DROP OFF, PROCEED TO EAST-DRIEFONTEIN ROAD, DROP OFF, PROCEED TO WEST-DRIEFONTEIN ROAD, DROP OFF, PROCEED TO FOURWAY STOP, TURN RIGHT INTO AGNEW ROAD, PROCEED OVER RAILWAY LINE INTO AGATE STREET, PROCEED PASS ANNAN ROAD, THEN TURN INTO ONXY AVENUE, AND THEN TURN LEFT INTO CARLETONVILLE TAXI RANK, DROP OFF AND LOAD AND BACK THE SAME ROUTE
- 7.1.1.2 BEKKERSDAL MAIN TAXI RANK KHOMO-EA-HLABA (Origin), JOHANNESBURG WANDERES MAIN RANK (Destination) - GPWRDMGWTS0524(1000141001H600050394)FROM BEKKERSDAL TAXI RANK, LOAD, PROCEED INTO KHOMO-EA-HLABA STREET, PROCEED PASS BEKKERSDAL WEST CLINIC UNTIL STOP SIGN, TURN RIGHT INTO R28. AT THE FOUR-WAY STOP, TURN LEFT INTO N12, PROCEED PASS ZUURBEKOM GARAGE, DROP OFF AND PICK UP, PROCEED TO LENZ N12 ROBOT, DROP OFF ALONG THE ROAD, PROCEED PASS THE SOWETO TURN-OFF, PROCEED ON N12, TURN LEFT INTO M2 EAST AND THEN TURN INTO RISSIK STREET. TURN RIGHT INTO BREE STREET AND THEN TURN LEFT INTO WANDERERS STREET, PROCEED AND ENTER WANDERES TAXI RANK. DROP OFF AND LOAD AND BACK THE SAME ROUTE.
- 7.1.1.2 BEKKERSDAL MAIN TAXI RANK KHOMO-EA-HLABA (Origin), WESTERN AREAS MINE MAIN TAXI RANK (Destination) - GPWRDMGWTS0517(1000141001GV00050391)FROM BEKKERSDAL MAIN RANK KHOMO-EA-HLABA STREET, LOAD,TURN LEFT INTO R28 PROCEED, PROCEED PAST SIMUNYE SETTLEMENT, PROCEED TO FOUR WAY STOP, DROP OFF AND LOAD THEN TURN LEFT INTO N12, THEN TURN RIGHT INTO A PRIVATE ROAD LEADING STRAIGHT TO WESTERN AREAS MINE TAXI RANK, DROP OFF AND LOAD AND RETURN THE SAME ROUTE
- 7.1.1.2 BEKKERSDAL MAIN TAXI RANK KHOMO-EA-HLABA (Origin), WESTONARIA MAIN TAXI RANK (EDWARD STREET) (Destination) - GPWRDMGWTS0505(1000141001GU00050392)FROM BEKKERSDAL MAIN TAXI RANK, LOAD, TURN RIGHT INTO KHOMO-EA-HLABA STREET, PROCEED AND TURN LEFT INTO R28, PROCEED AND TURN RIGHT INTO VAN DER BEIJL STREET. DROP OFF AND PICK UP, PROCEED TO GRINAKER, DROP OFF AND PICK UP, THEN TURN LEFT TO RAILWAY CROSSING, THEN TURN RIGHT INTO INDUSTRIAL AREA INTO DARFCALL STREET, PROCEED AND TURN LEFT INTO EDWARD AVENUE, PROCEED AND TURN RIGHT INTO THE WESTONARIA EDWARD STREET TAXI RANK. DROP OFF AND LOAD.

RETURN THE SAM EROUTE

ALTERNATIVELY: FROM R28, DROP OFF AT REAKAGA ROAD, PROCEED AND TURN BACK INTO EDWARD STREET, PROCEED ON EDWARD AND DROP OFF ALONG THE ROAD, PROCEED UNTIL YOU EBTER THE WESTONARION EDWARD STREET TAXI RANK

RETURN: TURN RIGHT INTO FORBES STREET, TURN LEFT INTO BOTHA STREET, TURN RIGHT INTO EDWARD STREET, AND PROCEED THROUGH THE SAME ROUTE TO BEKKERSDAL MAIN TAXI RANK.

- 7.1.1.2 BEKKERSDAL MAIN TAXI RANK KHOMO-EA-HLABA (Origin), LERATON HOSPITAL TAXI RANK (Destination) -GPWRDMGWTS0531(1000141001H910050388)FROM BEKKERSDAL MAIN RANK, LOAD, TURN LEFT INTO KHOMO-EA-HLABA STREET, TURN LEFT INTO PANYA-PANYA STREET, PROCEED TO THE NORTH WEST EXIT, TURN RIGHT INTO THE ROAD BETWEEN R28 & R558, THEN STRAIGHT AND TURN LEFT INTO R559. THEN STRAIGHT AND PASS A FOURWAY STOP, AND LEFT INTO LERATONG HOSPITAL MAIN TAXI RANK, DROP OFF AND LOAD. AND RETURN SAME ROUTE
- 7.1.1.2 BEKKERSDAL MAIN TAXI RANK KHOMO-EA-HLABA (Origin), COOKE 1, 2,3 & DOORNKOP MINE TAXI RANK (Destination) - GPWRDMGWTS0530(1000141001HA10050389)FROM BEKKERSDAL MAIN RANK, LOAD, TURN LEFT INTO KHOMO-EA-HLABA STREET, TURN LEFT INTO PANYA-PANYA STREET, THEN PROCEED TOWARDS THE NORTH-WEST, EXIT INTO THE ROAD BETWEEN R28 & R559, THEN TURN RIGHT INTO COOKE 2 MINE RANK, DROP OFF AND LOAD, PROCEED TO COOKE 3 MINE RANK, DROP OFF AND LOAD,PROCEED TO COOKE 1 MINE RANK, DROP OFF AND LOAD,RETURN BACK TO R559, PROCEED AND TURN LEFT INTO R558, PROCEED AND RETURN THE SAME ROUTE TO BEKKERSDAL
- 7.1.1.2 BEKKERSDAL MAIN TAXI RANK KHOMO-EA-HLABA (Origin), LENASIA & BARA MAIN TAXI RANK (STATRADE ROUTE MALL) (Destination) - GPWRDMGWTS0521(1000141001H200050390)FROM BEKKERSDAL MAIN RANK, RIGHT INTO KHOMO-EA-HLABA STREET, LOAD, THEN TURN LEFT INTO R28, THEN TURN LEFT INTO N12 LEADING TO JOHANNESBURG, THEN TURN RIGHT INTO R558 LEADING TO LENASIA, THEN TURN LEFT AND PROCEED OVER THE RAILWAY CROSSING, PROCEED TO MAIN RANK TRADE ROUTE MALL, DROP OFF, THEN BACK TO N12 LEADING TO JOHANNESBURG, THEN TURN LEFT INTO OLD POTCHEFSTROOM ROAD, STRAIGHT, PASS PROTEA GARDENS MALL, DROP OFF, PROCEED TO MOROKA POLICE STATION, DROP OFF ALONG THE ROAD, PROCEED TO PIMVILLE, DROP OFF, PROCEED TO BARAGWANATH TAXI RANK, DROP OFF AND LOAD AND RETURN THE SAME ROUTE.
- 7.1.1.2 BEKKERSDAL MAIN TAXI RANK KHOMO-EA-HLABA (Origin), ELISBURG MINE TAXI RANK (Destination) -GPWRDMGWTS0537(1000141001GW00050386)FROM BEKKERSDAL MAIN RANK, LOAD, TURN LEFT INTO KHOMO-EA-HLABA STREET, PROCEED AND TURN LEFT INTO R28,TURN RIGHT INTO N12, PROCEED STRAIGHT UNTIL TURNING RIGHT INTO ROAD PASSING HILLSHAVEN, TURN LEFT INTO ROAD LEADING TO ELISBURG MINE TAXI RANK, DROP OFF AND LOAD AND RETURN BACK TO BEKKERSDAL PASS WESTONARIA
- 7.1.1.2 BEKKERSDAL MAIN TAXI RANK KHOMO-EA-HLABA (Origin), VENTERSPOST AND TOWNSHIP PICK UP POINT NEXT TO POST OFFICE (Destination) - GPWRDMGWTS0532(1000141001H100050387)FROM BEKKERSDAL MAIN RANK, LOAD, TURN LEFT INTO KHOMO-EA-HLABA STREET, PROCEED STRAIGHT AND PASS THE R28, TURN RIGHT INTO A ROAD LEADING TO VENTERSPOST, PROCEED AND DROP OFF AT STOP SIGN, TURN RIGHT INTO VENTERSPOST PRIVATE ROAD, PROCEED AND ENTER VENTERSPOST TOWNSHIP TEMPORARY TAXI RANK NEXT TO POST OFFICE, DROP OFF AND LOAD. RETURN BACK THE SAME ROUTE
- 7.1.1.2 BEKKERSDAL MAIN TAXI RANK KHOMO-EA-HLABA (Origin), KLOOF MINE TAXI RANK (Destination) -GWRDMGWTS0536(1000141001GX00050384)FROM BEKKERSDAL MAIN RANK, LOAD, TURN LEFT INTO KHOMO-EA-HLABA STREET, PROCEED AND TURN LEFT INTO R28, TURN RIGHT INTO N12, THEN TURN LEFT INTO ROAD PASSING GLENHARVIE, THEN TURN LEFT INTO PRIVATE ROAD LEADING STRAIGHT TO KLOOF MINE TAXI RANK, DROP OFF AND LOAD AND RETURN BACK SAME ROUTE
- 7.1.1.3 BEKKERSDAL MAIN TAXI RANK KHOMO-EA-HLABA (Origin), CARLETONVILLE MAIN TAXI RANK (Destination) -GPWRDMGWTS0535(10001410000M10050385)FROM BEKKERSDAL MAIN RANK, LOAD, TURN LEFT INTO KHOMO-EA-HLABA STREET, PROCEED AND TURN LEFT INTO R28, PROCEED TILL FOUR-WAY STOP (JHB-POTCH), TURN RIGHT INTO N12 WEST, PROCEED AND TURN RIGHT INTO R501, PROCEED UNTIL FOUR-WAY STOP, TURN RIGHT INTO ADNEW STREET, PROCEED OVER RAILWAY LINE INTO AGATE STREET, PROCEED ACROSS ANNAN ROAD, PROCEED INTO ONXY AVENUE, THEN TURN LEFT INTO CARLETONVILLE TAXI RANK, DROP OFF AND LOAD AND BACK THE SAME ROUTE
- 7.1.1.3 BEKKERSDAL MAIN TAXI RANK KHOMO-EA-HLABA (Origin), LEEUDOORN MINE TAXI RANK (Destination) -GPWRDMGWTS0533(1000141001GY00050382)FROM BEKKERSDAL MAIN RANK, LOAD, TURN LEFT INTO KHOMO-EA-HLABA STREET, PROCEED AND TURN LEFT INTO R28, THEN TURN RIGHT INTO N12, TURN LEFT INTO PRIVATE ROAD PASSING GLENHARVIE, THEN TURN RIGHT INTO LEEUDORN MINE TAXI RANK, DROP OFF AND LOAD.

AND RETURN SAME ROUTE

- 7.1.1.3 BEKKERSDAL MAIN TAXI RANK KHOMO-EA-HLABA (Origin), LIBANON MINE TAXI RANK (Destination) -GPWRDMGWTS0534(1000141001GZ00050383)FROM BEKEKRSDAL MAIN RANK, LOAD, TURN LEFT INTO KHOMO-EA-HLABA STREET, PROCEED AND TURN LEFT INTO R28, TURN RIGHT INTO VANDERBIJL STREET, TURN LEFT AND PROCEED OVER RAILWAY LINE, TURN RIGHT INTO BRIDGES STREET, THEN PROCEED STRAIGHT TO LIBANON MINE TAXI RANK, DROP OFF AND LOAD RETURN USING SAME ROUTE BACK TO BEKKERSDAL
- 7.1.1.3 BEKKERSDAL MAIN TAXI RANK KHOMO-EA-HLABA (Origin), POORTJIE MAIN TAXI RANK (Destination) -GPWRDMGWTS0516(1000141001H000050380)FROM BEKKERSDAL MAIN RANK KHOMO-EA-HLABA STREET, LOAD, TURN LEFT INTO R28, PROCEED PAST SIMUNYE SETTLEMENT, PROCEED PASS FOUR WAY STOP, PROCEED ALONG R28 TO ENGEN GARAGE, DROP OFF AND PICK UP, THEN PROCEED STRAIGHT ALONG A ROAD LEADING TO VEREENIGING THEN TURN LEFT INTO A ROAD LEADING TO POORTJIE TAXI RANK, DROP OFF AND LOAD AND RETURN THE SAME ROUTE.
- 7.1.1.3 WESTONARIA MAIN TAXI RANK (DAVIES STREET) (Origin), WESTERN AREAS MINE MAIN TAXI RANK (Destination) - GPWRDMGWTS0508(1000141001GV00050381)FROM WESTONARIA DAVIES STREET RANK, LOAD, PROCEED INTO PRESIDENT STREET, PROCEED INTO VAN RIEBECK STREET, PROCEED INTO NEPTUNUS STREET, THEN TURN RIGHT INTO R28, PROCEED AND TURN LEFT INTO N12, THEN TURN RIGHT INTO A PRIVATE ROAD LEADING STRAIGHT TO WESTERN AREAS MINE TAXI RANK, DROP OFF AND LOAD AND RETURN THE SAME ROUTE.
- 1) AOGPGP0110127 2) E.M SEHOSHE 5501270743083

4) not available New OL

6)

 3) 3 REID STREET, BEKKERSDAL, WESTONARIA, 1779 GREATER WESTONARIA TRANSPORT SERVICES
 5) 1 x 13 (Seating) Gazette Number: WR30 (18 Apr 2012)

- 7.1.) Proposed List of Routes
- 7.1.1.) Minibus taxi-type service
- 7.1.1.1. BEKKERSDAL MAIN TAXI RANK KHOMO-EA-HLABA (Origin), ELISBURG MINE TAXI RANK (Destination) -GPWRDMGWTS0518(1000141001GW00050379)FROM BEKKERSDAL MAIN RANK INTO KHOMO-EA-HLABA STREET, LOAD; PROCEED TO R28 ROAD, TURN LEFT INTO R28, THEN PROCEED STRAIGHT AND CROSS THE FOUR WAY STOP, DROP OFF AND PICK UP, THEN TURN RIGHT INTO A ROAD WHICH PASSES HILLSHAVEN, THEN TURN LEFT INTO A ROAD LEADING TOWARD THE MINE AND TURN LEFT INTO A PRIVATE MINE ROAD LEADING TO ELISBURG MINE RANK AND RETURN THE SAME ROUTE
- 7.1.1.2. BEKKERSDAL MAIN TAXI RANK KHOMO-EA-HLABA (Origin), POORTJIE MAIN TAXI RANK (Destination) -GPWRDMGWTS0516(1000141001H000050380)FROM BEKKERSDAL MAIN RANK KHOMO-EA-HLABA STREET, LOAD, TURN LEFT INTO R28, PROCEED PAST SIMUNYE SETTLEMENT, PROCEED PASS FOUR WAY STOP, PROCEED ALONG R28 TO ENGEN GARAGE, DROP OFF AND PICK UP, THEN PROCEED STRAIGHT ALONG A ROAD LEADING TO VEREENIGING THEN TURN LEFT INTO A ROAD LEADING TO POORTJIE TAXI RANK, DROP OFF AND LOAD AND RETURN THE SAME ROUTE.
- 7.1.1.3. WESTONARIA MAIN TAXI RANK (DAVIES STREET) (Origin), WESTERN AREAS MINE MAIN TAXI RANK (Destination) - GPWRDMGWTS0508(1000141001GV00050381)FROM WESTONARIA DAVIES STREET RANK, LOAD, PROCEED INTO PRESIDENT STREET, PROCEED INTO VAN RIEBECK STREET, PROCEED INTO NEPTUNUS STREET, THEN TURN RIGHT INTO R28, PROCEED AND TURN LEFT INTO N12, THEN TURN RIGHT INTO A PRIVATE ROAD LEADING STRAIGHT TO WESTERN AREAS MINE TAXI RANK, DROP OFF AND LOAD AND RETURN THE SAME ROUTE.
- 7.1.1.4. BEKKERSDAL MAIN TAXI RANK KHOMO-EA-HLABA (Origin), LEEUDOORN MINE TAXI RANK (Destination) -GPWRDMGWTS0533(1000141001GY00050382)FROM BEKKERSDAL MAIN RANK, LOAD, TURN LEFT INTO KHOMO-EA-HLABA STREET, PROCEED AND TURN LEFT INTO R28, THEN TURN RIGHT INTO N12, TURN LEFT INTO PRIVATE ROAD PASSING GLENHARVIE, THEN TURN RIGHT INTO LEEUDORN MINE TAXI RANK, DROP OFF AND LOAD. AND RETURN SAME ROUTE
- 7.1.1.5. BEKKERSDAL MAIN TAXI RANK KHOMO-EA-HLABA (Origin), LIBANON MINE TAXI RANK (Destination) -GPWRDMGWTS0534(1000141001GZ00050383)FROM BEKEKRSDAL MAIN RANK, LOAD, TURN LEFT INTO KHOMO-EA-HLABA STREET, PROCEED AND TURN LEFT INTO R28, TURN RIGHT INTO VANDERBIJL STREET,

TURN LEFT AND PROCEED OVER RAILWAY LINE, TURN RIGHT INTO BRIDGES STREET, THEN PROCEED STRAIGHT TO LIBANON MINE TAXI RANK, DROP OFF AND LOAD RETURN USING SAME ROUTE BACK TO BEKKERSDAL

- 7.1.1.6. BEKKERSDAL MAIN TAXI RANK KHOMO-EA-HLABA (Origin), CARLETONVILLE MAIN TAXI RANK (Destination) -GPWRDMGWTS0535(10001410000M10050385)FROM BEKKERSDAL MAIN RANK, LOAD, TURN LEFT INTO KHOMO-EA-HLABA STREET, PROCEED AND TURN LEFT INTO R28, PROCEED TILL FOUR-WAY STOP (JHB-POTCH), TURN RIGHT INTO N12 WEST, PROCEED AND TURN RIGHT INTO R501, PROCEED UNTIL FOUR-WAY STOP, TURN RIGHT INTO ADNEW STREET, PROCEED OVER RAILWAY LINE INTO AGATE STREET, PROCEED ACROSS ANNAN ROAD, PROCEED INTO ONXY AVENUE, THEN TURN LEFT INTO CARLETONVILLE TAXI RANK, DROP OFF AND LOAD AND BACK THE SAME ROUTE
- 7.1.1.7. BEKKERSDAL MAIN TAXI RANK KHOMO-EA-HLABA (Origin), KLOOF MINE TAXI RANK (Destination) -GWRDMGWTS0536(1000141001GX00050384)FROM BEKKERSDAL MAIN RANK, LOAD, TURN LEFT INTO KHOMO-EA-HLABA STREET, PROCEED AND TURN LEFT INTO R28, TURN RIGHT INTO N12, THEN TURN LEFT INTO ROAD PASSING GLENHARVIE, THEN TURN LEFT INTO PRIVATE ROAD LEADING STRAIGHT TO KLOOF MINE TAXI RANK, DROP OFF AND LOAD AND RETURN BACK SAME ROUTE
- 7.1.1.8. BEKKERSDAL MAIN TAXI RANK KHOMO-EA-HLABA (Origin), LERATON HOSPITAL TAXI RANK (Destination) -GPWRDMGWTS0531(1000141001H910050388)FROM BEKKERSDAL MAIN RANK, LOAD, TURN LEFT INTO KHOMO-EA-HLABA STREET, TURN LEFT INTO PANYA-PANYA STREET, PROCEED TO THE NORTH WEST EXIT, TURN RIGHT INTO THE ROAD BETWEEN R28 & R558, THEN STRAIGHT AND TURN LEFT INTO R559. THEN STRAIGHT AND PASS A FOURWAY STOP, AND LEFT INTO LERATONG HOSPITAL MAIN TAXI RANK, DROP OFF AND LOAD. AND RETURN SAME ROUTE
- 7.1.1.9. BEKKERSDAL MAIN TAXI RANK KHOMO-EA-HLABA (Origin), VENTERSPOST AND TOWNSHIP PICK UP POINT NEXT TO POST OFFICE (Destination) - GPWRDMGWTS0532(1000141001H100050387)FROM BEKKERSDAL MAIN RANK, LOAD, TURN LEFT INTO KHOMO-EA-HLABA STREET, PROCEED STRAIGHT AND PASS THE R28, TURN RIGHT INTO A ROAD LEADING TO VENTERSPOST, PROCEED AND DROP OFF AT STOP SIGN, TURN RIGHT INTO VENTERSPOST PRIVATE ROAD, PROCEED AND ENTER VENTERSPOST TOWNSHIP TEMPORARY TAXI RANK NEXT TO POST OFFICE, DROP OFF AND LOAD. RETURN BACK THE SAME ROUTE
- 7.1.1.1 BEKKERSDAL MAIN TAXI RANK KHOMO-EA-HLABA (Origin), ELISBURG MINE TAXI RANK (Destination) -GPWRDMGWTS0537(1000141001GW00050386)FROM BEKKERSDAL MAIN RANK, LOAD, TURN LEFT INTO KHOMO-EA-HLABA STREET, PROCEED AND TURN LEFT INTO R28,TURN RIGHT INTO N12, PROCEED STRAIGHT UNTIL TURNING RIGHT INTO ROAD PASSING HILLSHAVEN, TURN LEFT INTO ROAD LEADING TO ELISBURG MINE TAXI RANK, DROP OFF AND LOAD AND RETURN BACK TO BEKKERSDAL PASS WESTONARIA
- 7.1.1.1 BEKKERSDAL MAIN TAXI RANK KHOMO-EA-HLABA (Origin), COOKE 1, 2,3 & DOORNKOP MINE TAXI RANK (Destination) - GPWRDMGWTS0530(1000141001HA10050389)FROM BEKKERSDAL MAIN RANK, LOAD, TURN LEFT INTO KHOMO-EA-HLABA STREET, TURN LEFT INTO PANYA-PANYA STREET, THEN PROCEED TOWARDS THE NORTH-WEST, EXIT INTO THE ROAD BETWEEN R28 & R559, THEN TURN RIGHT INTO COOKE 2 MINE RANK, DROP OFF AND LOAD, PROCEED TO COOKE 3 MINE RANK, DROP OFF AND LOAD,PROCEED TO COOKE 1 MINE RANK, DROP OFF AND LOAD,RETURN BACK TO R559, PROCEED AND TURN LEFT INTO R558, PROCEED AND RETURN THE SAME ROUTE TO BEKKERSDAL
- 7.1.1.1 BEKKERSDAL MAIN TAXI RANK KHOMO-EA-HLABA (Origin), WESTERN AREAS MINE MAIN TAXI RANK (Destination) - GPWRDMGWTS0517(1000141001GV00050391)FROM BEKKERSDAL MAIN RANK KHOMO-EA-HLABA STREET, LOAD,TURN LEFT INTO R28 PROCEED, PROCEED PAST SIMUNYE SETTLEMENT, PROCEED TO FOUR WAY STOP, DROP OFF AND LOAD THEN TURN LEFT INTO N12, THEN TURN RIGHT INTO A PRIVATE ROAD LEADING STRAIGHT TO WESTERN AREAS MINE TAXI RANK, DROP OFF AND LOAD AND RETURN THE SAME ROUTE
- 7.1.1.1 BEKKERSDAL MAIN TAXI RANK KHOMO-EA-HLABA (Origin), LENASIA & BARA MAIN TAXI RANK (STATRADE ROUTE MALL) (Destination) - GPWRDMGWTS0521(1000141001H200050390)FROM BEKKERSDAL MAIN RANK, RIGHT INTO KHOMO-EA-HLABA STREET, LOAD, THEN TURN LEFT INTO R28, THEN TURN LEFT INTO N12 LEADING TO JOHANNESBURG, THEN TURN RIGHT INTO R558 LEADING TO LENASIA, THEN TURN LEFT AND PROCEED OVER THE RAILWAY CROSSING, PROCEED TO MAIN RANK TRADE ROUTE MALL, DROP OFF, THEN BACK TO N12 LEADING TO JOHANNESBURG, THEN TURN LEFT INTO OLD POTCHEFSTROOM ROAD, STRAIGHT, PASS PROTEA GARDENS MALL, DROP OFF, PROCEED TO MOROKA POLICE STATION, DROP OFF

11

ALONG THE ROAD, PROCEED TO PIMVILLE, DROP OFF, PROCEED TO BARAGWANATH TAXI RANK, DROP OFF AND LOAD AND RETURN THE SAME ROUTE.

7.1.1.1 BEKKERSDAL MAIN TAXI RANK KHOMO-EA-HLABA (Origin), WESTONARIA MAIN TAXI RANK (EDWARD STREET) (Destination) - GPWRDMGWTS0505(1000141001GU00050392)FROM BEKKERSDAL MAIN TAXI RANK, LOAD, TURN RIGHT INTO KHOMO-EA-HLABA STREET, PROCEED AND TURN LEFT INTO R28, PROCEED AND TURN RIGHT INTO VAN DER BEIJL STREET. DROP OFF AND PICK UP, PROCEED TO GRINAKER, DROP OFF AND PICK UP, THEN TURN LEFT TO RAILWAY CROSSING, THEN TURN RIGHT INTO INDUSTRIAL AREA INTO DARFCALL STREET, PROCEED AND TURN LEFT INTO EDWARD AVENUE, PROCEED AND TURN RIGHT INTO THE WESTONARIA EDWARD STREET TAXI RANK. DROP OFF AND LOAD.

RETURN THE SAM EROUTE

ALTERNATIVELY: FROM R28, DROP OFF AT REAKAGA ROAD, PROCEED AND TURN BACK INTO EDWARD STREET, PROCEED ON EDWARD AND DROP OFF ALONG THE ROAD, PROCEED UNTIL YOU EBTER THE WESTONARION EDWARD STREET TAXI RANK

RETURN: TURN RIGHT INTO FORBES STREET, TURN LEFT INTO BOTHA STREET, TURN RIGHT INTO EDWARD STREET, AND PROCEED THROUGH THE SAME ROUTE TO BEKKERSDAL MAIN TAXI RANK.

- 7.1.1.1 BEKKERSDAL MAIN TAXI RANK KHOMO-EA-HLABA (Origin), JOHANNESBURG WANDERES MAIN RANK (Destination) - GPWRDMGWTS0524(1000141001H600050394)FROM BEKKERSDAL TAXI RANK, LOAD, PROCEED INTO KHOMO-EA-HLABA STREET, PROCEED PASS BEKKERSDAL WEST CLINIC UNTIL STOP SIGN, TURN RIGHT INTO R28. AT THE FOUR-WAY STOP, TURN LEFT INTO N12, PROCEED PASS ZUURBEKOM GARAGE, DROP OFF AND PICK UP, PROCEED TO LENZ N12 ROBOT, DROP OFF ALONG THE ROAD, PROCEED PASS THE SOWETO TURN-OFF, PROCEED ON N12, TURN LEFT INTO M2 EAST AND THEN TURN INTO RISSIK STREET. TURN RIGHT INTO BREE STREET AND THEN TURN LEFT INTO WANDERERS STREET, PROCEED AND ENTER WANDERES TAXI RANK. DROP OFF AND LOAD AND BACK THE SAME ROUTE.
- 7.1.1.1 BEKKERSDAL MAIN TAXI RANK KHOMO-EA-HLABA (Origin), CARLETONVILLE MAIN TAXI RANK (Destination) -GPWRDMGWTS0529(10001410000M10050393)FROM BEKKERSDAL TAXI RANK ON KHOMO-EA-HLABA STREET, LOAD, TURN LEFT INTO R28, PROCEED PAST SIMUNYE SETTLEMENT UNTIL FOURWAY STOP (JOHANNESBURG-POTCHEFSTROOM). TURN RIGHT INTO N12 WEST, PROCEED AND TURN RIGHT INTO R501, PROCEED TO COROBRICK, DROP OFF, PROCEED TO EAST-DRIEFONTEIN ROAD, DROP OFF, PROCEED TO WEST-DRIEFONTEIN ROAD, DROP OFF, PROCEED TO FOURWAY STOP, TURN RIGHT INTO AGNEW ROAD, PROCEED OVER RAILWAY LINE INTO AGATE STREET, PROCEED PASS ANNAN ROAD, THEN TURN INTO ONXY AVENUE, AND THEN TURN LEFT INTO CARLETONVILLE TAXI RANK, DROP OFF AND LOAD AND BACK THE SAME ROUTE
- 7.1.1.1 BEKKERSDAL MAIN TAXI RANK KHOMO-EA-HLABA (Origin), MACHAENENG TAXI RANK (Destination) -GPWRDMGWTS0547(1000141001H800050395)FROM BEKKERSDAL TAXI RANK, LOAD, TURN LEFT INTO KHOMO-EA-HLABA STREET, PROCEED AND TURN LEFT INTO R28 TO VEREENIGING, PROCEED AND PASS THE JHB-POTCH FOUR-WAY STOP. PROCEED ON R28 AND TURN LEFT INTO GOLDEN HIGHWAY, AND TURN RIGHT INTO EVATON. COLLECT HAWKERS FROM THE FOLLOWING ADDRESS – 293 AVENDAL RD, 276 BATES ROAD, 293 WEST ROAD, 380 AVONDAL ROAD, 277 AVONDAL RD BACK THE SAME ROUTE
- 7.1.1.1 WESTONARIA MAIN TAXI RANK (FORGES STREET) (Origin), RANDFONTEIN STATION MAIN TAXI RANK (Destination) - GPWRDMGWTS0501(1001GT1001G110050397)FROM WESTONARIA FORBES STREET MAIN TAXI RANK, LOAD, PROCEED INTO FORBES STREET, PROCEED INTO BOTHA STREET, PROCEED TO EDWARD STREET, PROCEED INTO R28, DROP-OFF AND LOAD NEXT TO SEGAETSHO ROAD, PROCEED TO NGQONYELA STREET, DROP -OFF AND PICK UP, PROCEED TO FOUR WAYS STOP, DROP OFF, PROCEED TO RANDFONTEIN MAIN REEF ROAD AND THEN TURN LEFT INTO TWEEDE STREET, TURN RIGHT INTO VILLAGE STREET, DROP OFF, PROCEED TO SUTHERLAND STREET, TURN RIGHT INTO RANDFONTEIN STATION MAIN TAXI RANK, DROP OFF AND LOAD. RETURN THE SAME ROUTE
- 7.1.1.1 BEKKERSDAL MAIN TAXI RANK KHOMO-EA-HLABA (Origin), RANDFONTEIN STATION MAIN TAXI RANK (Destination) - GPWRDMGWTS0525(1000141001G110050398)FROM KHOMO-EA-HLABA STREET, LOAD, TURN RIGHT INTO R28 TO RANDFONTEIN, PROCEED TO PELZVALLEY ROAD, DROP OFF AND PICK UP ALONG THE ROAD, PROCEED TO SEGAETSHO ROAD, DROP OFF AND PICK UP, PROCEED TO NGQONYELA STREET, DROP OFF AND PICK UP, PROCEED TO FOUR WAY STOP, DROP OFF, PROCEED TO RANDFONTEIN MAIN REEF ROAD, TURN LEFT INTO TWEEDE STREET, AND TURN RIGHT INTO VILLAGE STREET, DROP OFF, PROCEED TO SUTHERLAND STREET, TURN LEFT AND ENTER RANDFONTEIN STATION MAIN TAXI RANK, DROP OFF AND LOAD AND RETURN SAME ROUTE.

- 7.1.1.2 WESTONARIA MAIN TAXI RANK (DAVIES STREET) (Origin), LEEUDOORN MINE TAXI RANK (Destination) -GPWRDMGWTS0512(1000VO1001GY00050399)FROM WESTONARIA DAVIES STREET MAIN RANK, LOAD, TURN LEFT INTO PRESIDENT STEIN STREET, PROCEED AND TURN RIGHT INTO VAN BIEBEEK STREET, TURN RIGHT INTO JAN BLIGNAUT ROAD, PROCEED AND JOIN N12 LEADING TO POTCEFSTROOM, THEN TURN LEFT INTO A PRIVATE ROAD, DROP OFF AND LOAD, PROCEED PASS GLENHARVIE, THEN TURN RIGHT INTO A PRIVATE ROAD LEADING TO LEEUDORN MINE TAXI RANK, DROP OFF AND LOAD AND RETURN THE SAME ROUTE
- 7.1.1.2 BEKKERSDAL MAIN TAXI RANK KHOMO-EA-HLABA (Origin), WESTERN AREAS MINE MAIN TAXI RANK (Destination) - GPWRDMGWTS0538(1000VO1001GV00050401)FROM BEKKERSDAL MAIN TAXI RANK, LOAD, TURN LEFT INTO KHOMO-EA-HLABA STREET, TURN LEFT INTO R28, PROCEED PAST SIMUNYE SETTLEMENT, TURN LEFT INTO N12, THEN TURN RIGHT INTO PRIVATE ROAD LEADING TO WESTERN AREAS MINE TAXI RANK, DROP OFF AND LOAD. AND RETURN THE SAME ROUTE
- 7.1.1.2 WESTONARIA MAIN TAXI RANK (DAVIES STREET) (Origin), ELISBURG MINE TAXI RANK (Destination) -GPWRDMGWTS0509(1000VO1001GW00050402)FROM WESTONARIA DAVIES STREET RANK, LOAD, PROCEED INTO PRESIDENT STREET, PROCEED INTO VAN RIEBEECK STREET, PROCEED INTO NEPTUNUS STREET, THEN TURN RIGHT INTO R28, PROCEED PASS FOUR WAY STOP, DROP OFF AND PICK UP ALONG R28, PROCEED INTO R28 ROAD LEADING TO VEREENIGING, THEN TURN RIGHT INTO A PRIVATE ROAD PASSING HILLSHAVEN, DROP OFF AND PICK UP, THEN PROCEED INTO D1520 ROAD, TURN LEFT INTO A PRIVATE ROAD LEADING TO ELISBURG MINE TAXI RANK. DROP OFF AND LOAD AND RETURN THE SAME ROUTE.
- 7.1.1.2 WESTONARIA MAIN TAXI RANK (DAVIES STREET) (Origin), LENASIA & BARA STATION MAIN TAXI RANK (TRADE ROUTE MALL) (Destination) GPWRDMGWTS0522(1000VO1001H300050403)FROM WESTONARIA DAVIES STREET RANK, LOAD, PROCEED INTO PRESIDENT STREET, PROCEED INTO VAN RIEBEECK STREET, PROCEED INTO NEPUTUNUS STREET, TURN RIGHT INTO R28, THEN LEFT INTO N12, PROCEED TO ZUURBEKOM GARAGE, DROP OFF AND LOAD, PROCEED INTO R558, LEADING TO LENASIA, PROCEED OVER THE RAILWAY CROSSING, PROCEED TO TRADE ROUTE MALL MAIN RANK, DROP OFF BACK, RETURN BACK TO N12 LEADING TO JOHANNESBURG, THEN TURN LEFT INTO OLD POTCHEFSTROOM ROAD, PROCEED TO PROTEA GARDEN MALL, DROP OFF, PROCEED TO MOROKA POLICE STATION, DROP OFF ALONG THE ROAD, PROCEED TO BARAGWANATH TAXI RANK, DROP OFF AND LOAD. AND RETURN THE SAME ROUTE
- 7.1.1.2 WESTONARIA MAIN TAXI RANK (DAVIES STREET) (Origin), POORTJIE MAIN TAXI RANK (Destination) -GPWRDMGWTS0515(1000VO1001H000050400)FROM WESTONARIA DAVIES STREET RANK, LOAD, PROCEED INTO PRESIDENT STREET, PROCEED INTO NEPTUNUS STREET, THEN TURN RIGHT INTO R28, PROCEED PASS FOUR WAY STOP, ALONG R28 DROP OFF, PROCEED TO ENGEN GARAGE DROP OFF AND PICK UP, PROCEED TO JACHFONTEIN, DROP OFF AND PICK UP, PROCEED AND TURN LEFT INTO A ROAD LEADING TO POORTJIE MAIN RANK, DROP OFF AND LOAD AND RETURN THE SAME ROUTE
- 7.1.1.2 WESTONARIA MAIN TAXI RANK (DAVIES STREET) (Origin), RANDFONTEIN STATION MAIN TAXI RANK (Destination) - GPWRDMGWTS0526(1001GT1001G110050407)FROM FORBES STREET TAXI RANK, LOAD, PROCEED INTO FORBES STREET, PROCEED INTO BOTHA STREET, PROCEED UP TO EDWARDS STREET, TURN RIGHT INTO R28, PROCEED TO PEZVALLEY ROAD, DROP OFF, PROCEED TO SEGAETSHO ROAD DROP OFF, PROCEED TO NGQONYELA STREET, DROP OFF, PROCEED TO FOUR-WAY STOP, DROP OFF, PROCEED TO MAIN REEF ROAD IN RANDFONTEIN, TURN LEFT INTO TWEEDE STREET, TURN RIGHT INTO VILLAGE STREET, DROP OFF, PROCEED TO SUTHERLAND STREET, TURN LEFT INTO RANDFONTEIN STATION TAXI RANK, DROP OFF AND LOAD AND RETURN THE SAME ROUTE.
- 7.1.1.2 WESTONARIA MAIN TAXI RANK (DAVIES STREET) (Origin), KLOOF MINE TAXI RANK (Destination) -GPWRDMGWTS0510(1000VO1001GX00050404)FROM WESTONARIA DAVIES STREET TAXI RANK, LOAD, TURN LEFT INTO PRESIDENT STYN STREET, TURN RIGHT INTO VAN RIEBEECK STREET, TURN RIGHT INTO JAN BLIGNAUT STREET, THEN TURN RIGHT INTO N12 LEADING TO POTCHEFSTROOM, THEN TURN LEFT INTO A PRIVATE ROAD, DROP OFF AND PICK UP, TURN LEFT INTO BURNSKLOOF DRIVE, DROP OFF NEXT TO TOTAL GARAGE, PROCEED AND TURN LEFT INTO WATERKLOOF STREET, PROCEED PASS FOURWAY STOP, TURN RIGHT INTO BLOMSKLOOF DRIVE, PROCEED AND DROP OFF AND PICK UP AT SPAR, PROCEED AND TURN RIGHT INTO BULIERSKLOOF STREET, DROP OFF, PROCEED AND TURN LEFT INTO PROTEA AVENUE, DROP OFF, TURN BACK AT PINE STREET AND RETURN ALONG PROTEA AVENUE, TURN LEFT INTO GLENHARVIE ROAD, PROCEED PASS KLOOF MINE MAIN OFFICES, PROCEED AND TURN LEFT INTO THE KLOOF OLD POST OFFICES, PROCEED AND TURN RIGHT INTO THE MINE MAIN GATE, PROCEED INTO THE MINE TAXI RANK, DROP OFF AND LOAD.RETURN THE SAME ROUTE
- 7.1.1.2 WESTONARIA MAIN TAXI RANK (EDWARD STREET) (Origin), COOKE 3 MINE TAXI RANK (Destination) -

GPWRDMGWTS0527(1001GU1001HB10050405)FROM WESTONARIA EDWARD STREET MAIN TAXI RANK, LOAD, TURN RIGHT FORBES STREET, PROCEED AND TURN LEFT INTO VAN REEBIEK STREET, TURN LEFT INTO NEPTUNUS STREET, TURN RIGHT INTO R28, TURN LEFT INTO N12, PROCEED PASS SIMUNYE EXT 4, TURN LEFT INTO COOK SECTION PRIVATE RD, PROCEED ACROSS RAILWAY LINE, PROCEED AND ENTER COOK 3 MINE TAXI RANK, DROP OFF AND LOAD. RETURN THE SAME ROUTE

- 7.1.1.2 BEKKERSDAL MAIN TAXI RANK KHOMO-EA-HLABA (Origin), LEEUDOORN MINE TAXI RANK (Destination) -GPWRDMGWTS0511(1001H51001GY00051613)FROM BEKKERSDAL MAIN TAXI RANK, LOAD, TURN RIGHT INTO KHOMO-EA-HLABA STREET, PROCEED TO R28 ROAD, TURN LEFT INTO R28, THEN TURN RIGHT INTO N12, LEADING TO POTCHEFSTROOM, THEN TURN LEFT INTO A PRIVATE ROAD, DROP OFF AND LOAD, PROCEED PASS GLENHARVIE, THEN TURN RIGHT INTO A PRIVATE ROAD LEADING TO LEEUDORN MINE TAXI RANK DROP OFF AND LOAD AND RETURN THE SAME ROUTE.
- 7.1.1.2 WESTONARIA MAIN TAXI RANK (DAVIES STREET) (Origin), LIBANON MINE TAXI RANK (Destination) -GPWRDMGWTS0514(1000VO1001GZ00051614)FROM WESTONARIA DAVIES STREET TAXI RANK, LOAD, TURN LEFT INTO PRESIDENT STYN STREET, TURN RIGHT INTO BOTHA STREET WHICH JOINS BRIDGES STREET, THEN PROCEED STRAIGHT TO LIBANON MINE TAXI RANK. DROP OFF AND LOAD. AND RETURN THE SAME ROUTE
- 7.1.1.3 WESTONARIA MAIN TAXI RANK (DAVIES STREET) (Origin), CARLETONVILLE MAIN TAXI RANK (Destination) -GPWRDMGWTS0528(1000VO10000M10051617)FROM DAVIES STREET TAXI RANK, LOAD, PROCEED INTO ALLEN STREET, TURN RIGHT INTO BOTHA STREET, TURN LEFT INTO LIBANON GOLD MINE PRIVATE ROAD, THEN TURN RIGHT INTO N12 (JOHANNESBURG-POTCHEFSTROOM ROAD), THEN TURN RIGHT INTO R501, PROCEED PASS COROBRICK, DROP OFF, PROCEED TO EAST-DRIEFONTEIN ROAD, DROP OFF, PROCEED TO WEST-DRIEFONTEIN ROAD, DROP OFF, PROCEED TO FOUR WAY STOP, TURN INTO AGNEW STREET, PROCEED OVER RAILWAY LINE INTO AGATE STREET,PROCEED PASS ANNAN ROAD, THEN TURN INTO ONYX AVENUE, THEN TURN LEFT INTO CARLETONVILLE TAXI RANK, DROP OFF AND LOAD. AND BACK SAME ROUTE.
- 7.1.1.3 BEKKERSDAL MAIN TAXI RANK KHOMO-EA-HLABA (Origin), LIBANON MINE TAXI RANK (Destination) -GPWRDMGWTS0513(1001H51001GZ00050376)FROM BEKEKRSDAL MAIN RANK, LOAD, TURN LEFT INTO KHOMO-EA-HLABA STREET, PROCEED TO R28 ROAD,TURN LEFT INTO R28, TURN RIGHT INTO VANDERBIJL STREET, TURN LEFT AND PROCEED OVER THE RAIL-WAY CROSSING,THEN TURN RIGHT AND LEFT THEN PROCEED STRAIGHT AND TURN RIGHT INTO BRIDGES STREET, PROCEED STRAIGHT TO LIBANON MINE TAXI RANK, DROP OFF AND LOAD RETURN USING SAME ROUTE BACK TO BEKKERSDAL
- 7.1.1.3 BEKKERSDAL MAIN TAXI RANK KHOMO-EA-HLABA (Origin), POORTJIE MAIN TAXI RANK (Destination) -GWRDMGWTS0539(1001H51001H000050377)FROM BEKKERSDAL KHOMO-EA-HLABA TAXI RANK, LOAD, TURN LEFT INTO KHOMO-EA-HLABA STREET, PROCEED AND TURN LEFT INTO R28, PROCEED PASS FOURWAY STOP (JHB-POTCH), PROCEED ON R28 AND ENTER POORTJIE MAIN TAXI RANK, DROP OFF AND LOAD AND BACK USING SAME ROUTE TO BEKKERSDAL VIA WESTONARIA
- 7.1.1.3 BEKKERSDAL MAIN TAXI RANK KHOMO-EA-HLABA (Origin), KLOOF MINE TAXI RANK (Destination) -GPWRDMGWTS0519(1001H51001GX00050378)FROM BEKKERSDAL MAIN RANK INTO KHOMO-EA-HLABA STREET, LOAD, TURN LEFT INTO R28, PROCEED PAST SIMUNYE SETTLEMENT INTO FOURWAY STOP, THEN TURN RIGHT INTO N12, PROCEED TILL PROTEA, DROP OFF AND LOAD ALONG THE ROAD, PROCEED TILL LIBANON PRIVATE ROAD, DROP OFF AND PICK UP ALONG THE ROAD, PROCEED AND TURN LEFT INTO GLENHARVIE PRIVATE ROAD, PROCEED AND TURN LEFT INTO BARNSKLOOF DRIVE, DROP OFF AND PICK UP NEXT TO TOTAL GARAGE, PROCEED AND DROP OFF ALONG THE ROAD TILL STOP SIGN, THEN TURN LEFT INTO WATERSKLOOF STREET, PROCEED PASSING FOUR-WAY STOP, TURN RIGHT INTO BLOMSKLOOF STREET, DROP OFF AND PICK UP AT SPAR, PROCEED AND TURN RIGHT INTO DEVILLIERS KLOOF STREET, DROP OFF AND PICK UP TILL T-JUNCTION, TURN LEFT INTO PROTEA STREET, PROCEED AND DROP OFF/AND UP TILL PINE STREET AND RETURN THE SAME ROUTE, TURN LEFT INTO GLENHARVIE/KLOOF PRIVATE ROAD, PROCEED PASS KLOOF MINE OFFICES, DROP OFF AND PICK UP ALONG THE ROAD, PROCEED TO THREE WAY STOP AND TURN LEFT INTO KLOOF MINE TAXI RANK, DROP OFF AND LOAD AND BACK THE SAME ROUTE.
- 7.1.1.3 WESTONARIA MAIN TAXI RANK (DAVIES STREET) (Origin), VENTERSPOST AND TOWNSHIP PICK UP POINT NEXT TO POST OFFICE (Destination) - GPWRDMGWTS0520(1001GU1001H100050406)FROM WESTONARIA FORBES RANK, LOAD, TURN LEFT INTO FORBES STREET, THEN LEFT INTO CONDRINGTON STREET, THEN RIGHT OVER THE RAILWAY CROSSING, PROCEED AND TURN LEFT INTO VANDERBIJL STREET, PROCEED STRAIGHT TO VENTERPOST MINE, DROP OFF AND LOAD, THEN PROCEED TO VENTERPOST TOWNSHIP, DROP OFF AND LOAD.

AND RETURN THE SAME ROUTE.

1) AOGPGP0110128 2) MI MAIMELA 5909095787088 1	3) 5329 BEKKERSDAL, BEKKERSDAL, WESTONARIA, 1779 GREATER WESTONARIA TRANSPORT SERVICES		
4) not available New OL	5) 1 x 13 (Seating)		
6)	Gazette Number: WR30 (18 Apr 2012)		

7.1.) Proposed List of Routes

7.1.1.) Minibus taxi-type service

7.1.1.1. BEKKERSDAL MAIN TAXI RANK KHOMO-EA-HLABA (Origin), ELISBURG MINE TAXI RANK (Destination) -GPWRDMGWTS0518(1000141001GW00050379)FROM BEKKERSDAL MAIN RANK INTO KHOMO-EA-HLABA STREET, LOAD; PROCEED TO R28 ROAD, TURN LEFT INTO R28, THEN PROCEED STRAIGHT AND CROSS THE FOUR WAY STOP, DROP OFF AND PICK UP, THEN TURN RIGHT INTO A ROAD WHICH PASSES HILLSHAVEN, THEN TURN LEFT INTO A ROAD LEADING TOWARD THE MINE AND TURN LEFT INTO A PRIVATE MINE ROAD LEADING TO ELISBURG MINE RANK AND RETURN THE SAME ROUTE

- 7.1.1.2. BEKKERSDAL MAIN TAXI RANK KHOMO-EA-HLABA (Origin), KLOOF MINE TAXI RANK (Destination) -GPWRDMGWTS0519(1001H51001GX00050378)FROM BEKKERSDAL MAIN RANK INTO KHOMO-EA-HLABA STREET, LOAD, TURN LEFT INTO R28, PROCEED PAST SIMUNYE SETTLEMENT INTO FOURWAY STOP, THEN TURN RIGHT INTO N12, PROCEED TILL PROTEA, DROP OFF AND LOAD ALONG THE ROAD, PROCEED TILL LIBANON PRIVATE ROAD, DROP OFF AND PICK UP ALONG THE ROAD, PROCEED AND TURN LEFT INTO GLENHARVIE PRIVATE ROAD, PROCEED AND TURN LEFT INTO BARNSKLOOF DRIVE, DROP OFF AND PICK UP NEXT TO TOTAL GARAGE, PROCEED AND DROP OFF ALONG THE ROAD TILL STOP SIGN, THEN TURN LEFT INTO WATERSKLOOF STREET, PROCEED PASSING FOUR-WAY STOP, TURN RIGHT INTO BLOMSKLOOF STREET, DROP OFF AND PICK UP AT SPAR, PROCEED AND TURN RIGHT INTO DEVILLIERS KLOOF STREET, DROP OFF AND PICK UP AT SPAR, PROCEED AND TURN LEFT INTO DEVILLIERS KLOOF STREET, DROP OFF AND PICK UP AT SPAR, PROCEED AND TURN RIGHT INTO DEVILLIERS KLOOF STREET, DROP OFF AND PICK UP AT SPAR, PROCEED AND TURN RIGHT INTO DEVILLIERS KLOOF STREET, DROP OFF AND PICK UP AT SPAR, PROCEED AND TURN RIGHT INTO DEVILLIERS KLOOF STREET, DROP OFF AND PICK UP AT SPAR, PROCEED AND TURN RIGHT INTO DEVILLIERS KLOOF STREET, DROP OFF AND PICK UP AT SPAR, PROCEED AND TURN RIGHT INTO DEVILLIERS KLOOF STREET, DROP OFF AND PICK UP AT SPAR, PROCEED AND TURN RIGHT INTO DEVILLIERS KLOOF STREET, DROP OFF AND PICK UP AT SPAR, PROCEED AND TURN RIGHT INTO DEVILLIERS KLOOF STREET, DROP OFF AND PICK UP AT SPAR, PROCEED AND DROP OFF/PICK UP TILL PINE STREET AND RETURN THE SAME ROUTE, TURN LEFT INTO GLENHARVIE/KLOOF PRIVATE ROAD, PROCEED PASS KLOOF MINE OFFICES, DROP OFF AND PICK UP ALONG THE ROAD, PROCEED TO THREE WAY STOP AND TURN LEFT INTO KLOOF MINE TAXI RANK, DROP OFF AND LOAD AND BACK THE SAME ROUTE.
- 7.1.1.3. BEKKERSDAL MAIN TAXI RANK KHOMO-EA-HLABA (Origin), POORTJIE MAIN TAXI RANK (Destination) -GWRDMGWTS0539(1001H51001H000050377)FROM BEKKERSDAL KHOMO-EA-HLABA TAXI RANK, LOAD, TURN LEFT INTO KHOMO-EA-HLABA STREET, PROCEED AND TURN LEFT INTO R28, PROCEED PASS FOURWAY STOP (JHB-POTCH), PROCEED ON R28 AND ENTER POORTJIE MAIN TAXI RANK, DROP OFF AND LOAD AND BACK USING SAME ROUTE TO BEKKERSDAL VIA WESTONARIA
- 7.1.1.4. WESTONARIA MAIN TAXI RANK (DAVIES STREET) (Origin), CARLETONVILLE MAIN TAXI RANK (Destination) -GPWRDMGWTS0528(1000VO10000M10051617)FROM DAVIES STREET TAXI RANK, LOAD, PROCEED INTO ALLEN STREET, TURN RIGHT INTO BOTHA STREET, TURN LEFT INTO LIBANON GOLD MINE PRIVATE ROAD, THEN TURN RIGHT INTO N12 (JOHANNESBURG-POTCHEFSTROOM ROAD), THEN TURN RIGHT INTO R501, PROCEED PASS COROBRICK, DROP OFF, PROCEED TO EAST-DRIEFONTEIN ROAD, DROP OFF, PROCEED TO WEST-DRIEFONTEIN ROAD, DROP OFF, PROCEED TO FOUR WAY STOP, TURN INTO AGNEW STREET, PROCEED OVER RAILWAY LINE INTO AGATE STREET,PROCEED PASS ANNAN ROAD, THEN TURN INTO ONYX AVENUE, THEN TURN LEFT INTO CARLETONVILLE TAXI RANK, DROP OFF AND LOAD. AND BACK SAME ROUTE.
- 7.1.1.5. WESTONARIA MAIN TAXI RANK (DAVIES STREET) (Origin), LIBANON MINE TAXI RANK (Destination) -GPWRDMGWTS0514(1000VO1001GZ00051614)FROM WESTONARIA DAVIES STREET TAXI RANK, LOAD, TURN LEFT INTO PRESIDENT STYN STREET, TURN RIGHT INTO BOTHA STREET WHICH JOINS BRIDGES STREET, THEN PROCEED STRAIGHT TO LIBANON MINE TAXI RANK. DROP OFF AND LOAD. AND RETURN THE SAME ROUTE
- 7.1.1.6. BEKKERSDAL MAIN TAXI RANK KHOMO-EA-HLABA (Origin), LEEUDOORN MINE TAXI RANK (Destination) -GPWRDMGWTS0511(1001H51001GY00051613)FROM BEKKERSDAL MAIN TAXI RANK, LOAD, TURN RIGHT INTO KHOMO-EA-HLABA STREET, PROCEED TO R28 ROAD, TURN LEFT INTO R28, THEN TURN RIGHT INTO N12, LEADING TO POTCHEFSTROOM, THEN TURN LEFT INTO A PRIVATE ROAD, DROP OFF AND LOAD, PROCEED PASS GLENHARVIE, THEN TURN RIGHT INTO A PRIVATE ROAD LEADING TO LEEUDORN MINE TAXI RANK DROP OFF AND LOAD AND RETURN THE SAME ROUTE.

- 7.1.1.7. WESTONARIA MAIN TAXI RANK (EDWARD STREET) (Origin), COOKE 3 MINE TAXI RANK (Destination) -GPWRDMGWTS0527(1001GU1001HB10050405)FROM WESTONARIA EDWARD STREET MAIN TAXI RANK, LOAD, TURN RIGHT FORBES STREET, PROCEED AND TURN LEFT INTO VAN REEBIEK STREET, TURN LEFT INTO NEPTUNUS STREET, TURN RIGHT INTO R28, TURN LEFT INTO N12, PROCEED PASS SIMUNYE EXT 4, TURN LEFT INTO COOK SECTION PRIVATE RD, PROCEED ACROSS RAILWAY LINE, PROCEED AND ENTER COOK 3 MINE TAXI RANK, DROP OFF AND LOAD. RETURN THE SAME ROUTE
- 7.1.1.8. WESTONARIA MAIN TAXI RANK (DAVIES STREET) (Origin), VENTERSPOST AND TOWNSHIP PICK UP POINT NEXT TO POST OFFICE (Destination) - GPWRDMGWTS0520(1001GU1001H100050406)FROM WESTONARIA FORBES RANK, LOAD, TURN LEFT INTO FORBES STREET, THEN LEFT INTO CONDRINGTON STREET, THEN RIGHT OVER THE RAILWAY CROSSING, PROCEED AND TURN LEFT INTO VANDERBIJL STREET, PROCEED STRAIGHT TO VENTERPOST MINE, DROP OFF AND LOAD, THEN PROCEED TO VENTERPOST TOWNSHIP, DROP OFF AND LOAD. AND RETURN THE SAME ROUTE.
- 7.1.1.9. WESTONARIA MAIN TAXI RANK (DAVIES STREET) (Origin), RANDFONTEIN STATION MAIN TAXI RANK (Destination) - GPWRDMGWTS0526(1001GT1001G110050407)FROM FORBES STREET TAXI RANK, LOAD, PROCEED INTO FORBES STREET, PROCEED INTO BOTHA STREET, PROCEED UP TO EDWARDS STREET, TURN RIGHT INTO R28, PROCEED TO PEZVALLEY ROAD, DROP OFF, PROCEED TO SEGAETSHO ROAD DROP OFF, PROCEED TO NGQONYELA STREET, DROP OFF, PROCEED TO FOUR-WAY STOP, DROP OFF, PROCEED TO MAIN REEF ROAD IN RANDFONTEIN, TURN LEFT INTO TWEEDE STREET, TURN RIGHT INTO VILLAGE STREET, DROP OFF, PROCEED TO SUTHERLAND STREET, TURN LEFT INTO RANDFONTEIN STATION TAXI RANK, DROP OFF AND LOAD AND RETURN THE SAME ROUTE.
- 7.1.1.1 WESTONARIA MAIN TAXI RANK (DAVIES STREET) (Origin), ELISBURG MINE TAXI RANK (Destination) -GPWRDMGWTS0509(1000VO1001GW00050402)FROM WESTONARIA DAVIES STREET RANK, LOAD, PROCEED INTO PRESIDENT STREET, PROCEED INTO VAN RIEBEECK STREET, PROCEED INTO NEPTUNUS STREET, THEN TURN RIGHT INTO R28, PROCEED PASS FOUR WAY STOP, DROP OFF AND PICK UP ALONG R28, PROCEED INTO R28 ROAD LEADING TO VEREENIGING, THEN TURN RIGHT INTO A PRIVATE ROAD PASSING HILLSHAVEN, DROP OFF AND PICK UP, THEN PROCEED INTO D1520 ROAD, TURN LEFT INTO A PRIVATE ROAD LEADING TO ELISBURG MINE TAXI RANK. DROP OFF AND LOAD AND RETURN THE SAME ROUTE.
- 7.1.1.1 WESTONARIA MAIN TAXI RANK (DAVIES STREET) (Origin), LENASIA & BARA STATION MAIN TAXI RANK (TRADE ROUTE MALL) (Destination) GPWRDMGWTS0522(1000VO1001H300050403)FROM WESTONARIA DAVIES STREET RANK, LOAD, PROCEED INTO PRESIDENT STREET, PROCEED INTO VAN RIEBEECK STREET, PROCEED INTO NEPUTUNUS STREET, TURN RIGHT INTO R28, THEN LEFT INTO N12, PROCEED TO ZUURBEKOM GARAGE, DROP OFF AND LOAD, PROCEED INTO R558, LEADING TO LENASIA, PROCEED OVER THE RAILWAY CROSSING, PROCEED TO TRADE ROUTE MALL MAIN RANK, DROP OFF BACK, RETURN BACK TO N12 LEADING TO JOHANNESBURG, THEN TURN LEFT INTO OLD POTCHEFSTROOM ROAD, PROCEED TO PROTEA GARDEN MALL, DROP OFF, PROCEED TO MOROKA POLICE STATION, DROP OFF ALONG THE ROAD, PROCEED TO PIMVILLE, DROP OFF ALONG THE ROAD, PROCEED TO BARAGWANATH TAXI RANK, DROP OFF AND LOAD.
 - AND RETURN THE SAME ROUTE
- 7.1.1.1 WESTONARIA MAIN TAXI RANK (DAVIES STREET) (Origin), KLOOF MINE TAXI RANK (Destination) -GPWRDMGWTS0510(1000VO1001GX00050404)FROM WESTONARIA DAVIES STREET TAXI RANK, LOAD, TURN LEFT INTO PRESIDENT STYN STREET, TURN RIGHT INTO VAN RIEBEECK STREET, TURN RIGHT INTO JAN BLIGNAUT STREET, THEN TURN RIGHT INTO N12 LEADING TO POTCHEFSTROOM, THEN TURN LEFT INTO A PRIVATE ROAD, DROP OFF AND PICK UP, TURN LEFT INTO BURNSKLOOF DRIVE, DROP OFF NEXT TO TOTAL GARAGE, PROCEED AND TURN LEFT INTO WATERKLOOF STREET, PROCEED PASS FOURWAY STOP, TURN RIGHT INTO BLOMSKLOOF DRIVE, PROCEED AND DROP OFF AND PICK UP AT SPAR, PROCEED AND TURN RIGHT INTO BLUILLIERSKLOOF STREET, DROP OFF, PROCEED AND TURN LEFT INTO PROTEA AVENUE, DROP OFF, TURN BACK AT PINE STREET AND RETURN ALONG PROTEA AVENUE, TURN LEFT INTO GLENHARVIE ROAD, PROCEED PASS KLOOF MINE MAIN OFFICES, PROCEED AND TURN LEFT INTO THE KLOOF OLD POST OFFICES, PROCEED AND TURN RIGHT INTO THE MINE MAIN GATE, PROCEED INTO THE MINE TAXI RANK, DROP OFF AND LOAD.RETURN THE SAME ROUTE
- 7.1.1.1 BEKKERSDAL MAIN TAXI RANK KHOMO-EA-HLABA (Origin), WESTERN AREAS MINE MAIN TAXI RANK (Destination) - GPWRDMGWTS0538(1000VO1001GV00050401)FROM BEKKERSDAL MAIN TAXI RANK, LOAD, TURN LEFT INTO KHOMO-EA-HLABA STREET, TURN LEFT INTO R28, PROCEED PAST SIMUNYE SETTLEMENT, TURN LEFT INTO N12, THEN TURN RIGHT INTO PRIVATE ROAD LEADING TO WESTERN AREAS MINE TAXI RANK, DROP OFF AND LOAD. AND RETURN THE SAME ROUTE

- 7.1.1.1 WESTONARIA MAIN TAXI RANK (DAVIES STREET) (Origin), LEEUDOORN MINE TAXI RANK (Destination) -GPWRDMGWTS0512(1000VO1001GY00050399)FROM WESTONARIA DAVIES STREET MAIN RANK, LOAD, TURN LEFT INTO PRESIDENT STEIN STREET, PROCEED AND TURN RIGHT INTO VAN BIEBEEK STREET, TURN RIGHT INTO JAN BLIGNAUT ROAD, PROCEED AND JOIN N12 LEADING TO POTCEFSTROOM, THEN TURN LEFT INTO A PRIVATE ROAD, DROP OFF AND LOAD, PROCEED PASS GLENHARVIE, THEN TURN RIGHT INTO A PRIVATE ROAD LEADING TO LEEUDORN MINE TAXI RANK, DROP OFF AND LOAD AND RETURN THE SAME ROUTE
- 7.1.1.1 WESTONARIA MAIN TAXI RANK (DAVIES STREET) (Origin), POORTJIE MAIN TAXI RANK (Destination) -GPWRDMGWTS0515(1000VO1001H000050400)FROM WESTONARIA DAVIES STREET RANK, LOAD, PROCEED INTO PRESIDENT STREET, PROCEED INTO NEPTUNUS STREET, THEN TURN RIGHT INTO R28, PROCEED PASS FOUR WAY STOP, ALONG R28 DROP OFF, PROCEED TO ENGEN GARAGE DROP OFF AND PICK UP, PROCEED TO JACHFONTEIN, DROP OFF AND PICK UP, PROCEED AND TURN LEFT INTO A ROAD LEADING TO POORTJIE MAIN RANK, DROP OFF AND LOAD AND RETURN THE SAME ROUTE
- 7.1.1.1 WESTONARIA MAIN TAXI RANK (FORGES STREET) (Origin), RANDFONTEIN STATION MAIN TAXI RANK (Destination) - GPWRDMGWTS0501(1001GT1001G110050397)FROM WESTONARIA FORBES STREET MAIN TAXI RANK, LOAD, PROCEED INTO FORBES STREET, PROCEED INTO BOTHA STREET, PROCEED TO EDWARD STREET, PROCEED INTO R28, DROP-OFF AND LOAD NEXT TO SEGAETSHO ROAD, PROCEED TO NGQONYELA STREET, DROP -OFF AND PICK UP, PROCEED TO FOUR WAYS STOP, DROP OFF, PROCEED TO RANDFONTEIN MAIN REEF ROAD AND THEN TURN LEFT INTO TWEEDE STREET, TURN RIGHT INTO VILLAGE STREET, DROP OFF, PROCEED TO SUTHERLAND STREET, TURN RIGHT INTO RANDFONTEIN STATION MAIN TAXI RANK, DROP OFF AND LOAD. RETURN THE SAME ROUTE
- 7.1.1.1 BEKKERSDAL MAIN TAXI RANK KHOMO-EA-HLABA (Origin), RANDFONTEIN STATION MAIN TAXI RANK (Destination) - GPWRDMGWTS0525(1000141001G110050398)FROM KHOMO-EA-HLABA STREET, LOAD, TURN RIGHT INTO R28 TO RANDFONTEIN, PROCEED TO PELZVALLEY ROAD, DROP OFF AND PICK UP ALONG THE ROAD, PROCEED TO SEGAETSHO ROAD, DROP OFF AND PICK UP, PROCEED TO NGQONYELA STREET, DROP OFF AND PICK UP, PROCEED TO FOUR WAY STOP, DROP OFF, PROCEED TO RANDFONTEIN MAIN REEF ROAD, TURN LEFT INTO TWEEDE STREET, AND TURN RIGHT INTO VILLAGE STREET, DROP OFF, PROCEED TO SUTHERLAND STREET, TURN LEFT AND ENTER RANDFONTEIN STATION MAIN TAXI RANK, DROP OFF AND LOAD AND RETURN SAME ROUTE.
- 7.1.1.1 BEKKERSDAL MAIN TAXI RANK KHOMO-EA-HLABA (Origin), MACHAENENG TAXI RANK (Destination) -GPWRDMGWTS0547(1000141001H800050395)FROM BEKKERSDAL TAXI RANK, LOAD, TURN LEFT INTO KHOMO-EA-HLABA STREET, PROCEED AND TURN LEFT INTO R28 TO VEREENIGING, PROCEED AND PASS THE JHB-POTCH FOUR-WAY STOP. PROCEED ON R28 AND TURN LEFT INTO GOLDEN HIGHWAY, AND TURN RIGHT INTO EVATON. COLLECT HAWKERS FROM THE FOLLOWING ADDRESS – 293 AVENDAL RD, 276 BATES ROAD, 293 WEST ROAD, 380 AVONDAL ROAD, 277 AVONDAL RD BACK THE SAME ROUTE
- 7.1.1.1 BEKKERSDAL MAIN TAXI RANK KHOMO-EA-HLABA (Origin), JOHANNESBURG WANDERES MAIN RANK (Destination) - GPWRDMGWTS0524(1000141001H600050394)FROM BEKKERSDAL TAXI RANK, LOAD, PROCEED INTO KHOMO-EA-HLABA STREET, PROCEED PASS BEKKERSDAL WEST CLINIC UNTIL STOP SIGN, TURN RIGHT INTO R28. AT THE FOUR-WAY STOP, TURN LEFT INTO N12, PROCEED PASS ZUURBEKOM GARAGE, DROP OFF AND PICK UP, PROCEED TO LENZ N12 ROBOT, DROP OFF ALONG THE ROAD, PROCEED PASS THE SOWETO TURN-OFF, PROCEED ON N12, TURN LEFT INTO M2 EAST AND THEN TURN INTO RISSIK STREET. TURN RIGHT INTO BREE STREET AND THEN TURN LEFT INTO WANDERERS STREET, PROCEED AND ENTER WANDERES TAXI RANK. DROP OFF AND LOAD AND BACK THE SAME ROUTE.
- 7.1.1.2 BEKKERSDAL MAIN TAXI RANK KHOMO-EA-HLABA (Origin), WESTERN AREAS MINE MAIN TAXI RANK (Destination) - GPWRDMGWTS0517(1000141001GV00050391)FROM BEKKERSDAL MAIN RANK KHOMO-EA-HLABA STREET, LOAD, TURN LEFT INTO R28 PROCEED, PROCEED PAST SIMUNYE SETTLEMENT, PROCEED TO FOUR WAY STOP, DROP OFF AND LOAD THEN TURN LEFT INTO N12, THEN TURN RIGHT INTO A PRIVATE ROAD LEADING STRAIGHT TO WESTERN AREAS MINE TAXI RANK, DROP OFF AND LOAD AND RETURN THE SAME ROUTE
- 7.1.1.2 BEKKERSDAL MAIN TAXI RANK KHOMO-EA-HLABA (Origin), CARLETONVILLE MAIN TAXI RANK (Destination) -GPWRDMGWTS0529(10001410000M10050393)FROM BEKKERSDAL TAXI RANK ON KHOMO-EA-HLABA STREET, LOAD, TURN LEFT INTO R28, PROCEED PAST SIMUNYE SETTLEMENT UNTIL FOURWAY STOP (JOHANNESBURG-POTCHEFSTROOM). TURN RIGHT INTO N12 WEST, PROCEED AND TURN RIGHT INTO R501, PROCEED TO COROBRICK, DROP OFF, PROCEED TO EAST-DRIEFONTEIN ROAD, DROP OFF, PROCEED TO WEST-DRIEFONTEIN ROAD, DROP OFF, PROCEED TO FOURWAY STOP, TURN RIGHT INTO AGNEW ROAD, PROCEED OVER RAILWAY LINE INTO AGATE STREET, PROCEED PASS ANNAN ROAD, THEN TURN INTO ONXY

AVENUE, AND THEN TURN LEFT INTO CARLETONVILLE TAXI RANK, DROP OFF AND LOAD AND BACK THE SAME ROUTE

7.1.1.2 BEKKERSDAL MAIN TAXI RANK KHOMO-EA-HLABA (Origin), WESTONARIA MAIN TAXI RANK (EDWARD STREET) (Destination) - GPWRDMGWTS0505(1000141001GU00050392)FROM BEKKERSDAL MAIN TAXI RANK, LOAD, TURN RIGHT INTO KHOMO-EA-HLABA STREET, PROCEED AND TURN LEFT INTO R28, PROCEED AND TURN RIGHT INTO VAN DER BEIJL STREET. DROP OFF AND PICK UP, PROCEED TO GRINAKER, DROP OFF AND PICK UP, THEN TURN LEFT TO RAILWAY CROSSING, THEN TURN RIGHT INTO INDUSTRIAL AREA INTO DARFCALL STREET, PROCEED AND TURN LEFT INTO EDWARD AVENUE, PROCEED AND TURN RIGHT INTO THE WESTONARIA EDWARD STREET TAXI RANK. DROP OFF AND LOAD.

RETURN THE SAM EROUTE

ALTERNATIVELY: FROM R28, DROP OFF AT REAKAGA ROAD, PROCEED AND TURN BACK INTO EDWARD STREET, PROCEED ON EDWARD AND DROP OFF ALONG THE ROAD, PROCEED UNTIL YOU EBTER THE WESTONARION EDWARD STREET TAXI RANK

- 7.1.1.2 BEKKERSDAL MAIN TAXI RANK KHOMO-EA-HLABA (Origin), COOKE 1, 2,3 & DOORNKOP MINE TAXI RANK (Destination) - GPWRDMGWTS0530(1000141001HA10050389)FROM BEKKERSDAL MAIN RANK, LOAD, TURN LEFT INTO KHOMO-EA-HLABA STREET, TURN LEFT INTO PANYA-PANYA STREET, THEN PROCEED TOWARDS THE NORTH-WEST, EXIT INTO THE ROAD BETWEEN R28 & R559, THEN TURN RIGHT INTO COOKE 2 MINE RANK, DROP OFF AND LOAD, PROCEED TO COOKE 3 MINE RANK, DROP OFF AND LOAD,PROCEED TO COOKE 1 MINE RANK, DROP OFF AND LOAD,RETURN BACK TO R559, PROCEED AND TURN LEFT INTO R558, PROCEED AND RETURN THE SAME ROUTE TO BEKKERSDAL
- 7.1.1.2 BEKKERSDAL MAIN TAXI RANK KHOMO-EA-HLABA (Origin), LENASIA & BARA MAIN TAXI RANK (STATRADE ROUTE MALL) (Destination) - GPWRDMGWTS0521(1000141001H200050390)FROM BEKKERSDAL MAIN RANK, RIGHT INTO KHOMO-EA-HLABA STREET, LOAD, THEN TURN LEFT INTO R28, THEN TURN LEFT INTO N12 LEADING TO JOHANNESBURG, THEN TURN RIGHT INTO R558 LEADING TO LENASIA, THEN TURN LEFT AND PROCEED OVER THE RAILWAY CROSSING, PROCEED TO MAIN RANK TRADE ROUTE MALL, DROP OFF, THEN BACK TO N12 LEADING TO JOHANNESBURG, THEN TURN LEFT INTO OLD POTCHEFSTROOM ROAD, STRAIGHT, PASS PROTEA GARDENS MALL, DROP OFF, PROCEED TO MOROKA POLICE STATION, DROP OFF ALONG THE ROAD, PROCEED TO PIMVILLE, DROP OFF, PROCEED TO BARAGWANATH TAXI RANK, DROP OFF AND LOAD AND RETURN THE SAME ROUTE.
- 7.1.1.2 BEKKERSDAL MAIN TAXI RANK KHOMO-EA-HLABA (Origin), VENTERSPOST AND TOWNSHIP PICK UP POINT NEXT TO POST OFFICE (Destination) - GPWRDMGWTS0532(1000141001H100050387)FROM BEKKERSDAL MAIN RANK, LOAD, TURN LEFT INTO KHOMO-EA-HLABA STREET, PROCEED STRAIGHT AND PASS THE R28, TURN RIGHT INTO A ROAD LEADING TO VENTERSPOST, PROCEED AND DROP OFF AT STOP SIGN, TURN RIGHT INTO VENTERSPOST PRIVATE ROAD, PROCEED AND ENTER VENTERSPOST TOWNSHIP TEMPORARY TAXI RANK NEXT TO POST OFFICE, DROP OFF AND LOAD. RETURN BACK THE SAME ROUTE
- 7.1.1.2 BEKKERSDAL MAIN TAXI RANK KHOMO-EA-HLABA (Origin), LERATON HOSPITAL TAXI RANK (Destination) -GPWRDMGWTS0531(1000141001H910050388)FROM BEKKERSDAL MAIN RANK, LOAD, TURN LEFT INTO KHOMO-EA-HLABA STREET, TURN LEFT INTO PANYA-PANYA STREET, PROCEED TO THE NORTH WEST EXIT, TURN RIGHT INTO THE ROAD BETWEEN R28 & R558, THEN STRAIGHT AND TURN LEFT INTO R559. THEN STRAIGHT AND PASS A FOURWAY STOP, AND LEFT INTO LERATONG HOSPITAL MAIN TAXI RANK, DROP OFF AND LOAD. AND RETURN SAME ROUTE
- 7.1.1.2 BEKKERSDAL MAIN TAXI RANK KHOMO-EA-HLABA (Origin), CARLETONVILLE MAIN TAXI RANK (Destination) -GPWRDMGWTS0535(10001410000M10050385)FROM BEKKERSDAL MAIN RANK, LOAD, TURN LEFT INTO KHOMO-EA-HLABA STREET, PROCEED AND TURN LEFT INTO R28, PROCEED TILL FOUR-WAY STOP (JHB-POTCH), TURN RIGHT INTO N12 WEST, PROCEED AND TURN RIGHT INTO R501, PROCEED UNTIL FOUR-WAY STOP, TURN RIGHT INTO ADNEW STREET, PROCEED OVER RAILWAY LINE INTO AGATE STREET, PROCEED ACROSS ANNAN ROAD, PROCEED INTO ONXY AVENUE, THEN TURN LEFT INTO CARLETONVILLE TAXI RANK, DROP OFF AND LOAD AND BACK THE SAME ROUTE
- 7.1.1.2 BEKKERSDAL MAIN TAXI RANK KHOMO-EA-HLABA (Origin), ELISBURG MINE TAXI RANK (Destination) -GPWRDMGWTS0537(1000141001GW00050386)FROM BEKKERSDAL MAIN RANK, LOAD, TURN LEFT INTO

KHOMO-EA-HLABA STREET, PROCEED AND TURN LEFT INTO R28,TURN RIGHT INTO N12, PROCEED STRAIGHT UNTIL TURNING RIGHT INTO ROAD PASSING HILLSHAVEN, TURN LEFT INTO ROAD LEADING TO ELISBURG MINE TAXI RANK, DROP OFF AND LOAD AND RETURN BACK TO BEKKERSDAL PASS WESTONARIA

- 7.1.1.2 BEKKERSDAL MAIN TAXI RANK KHOMO-EA-HLABA (Origin), LIBANON MINE TAXI RANK (Destination) -GPWRDMGWTS0534(1000141001GZ00050383)FROM BEKEKRSDAL MAIN RANK, LOAD, TURN LEFT INTO KHOMO-EA-HLABA STREET, PROCEED AND TURN LEFT INTO R28, TURN RIGHT INTO VANDERBIJL STREET, TURN LEFT AND PROCEED OVER RAILWAY LINE, TURN RIGHT INTO BRIDGES STREET, THEN PROCEED STRAIGHT TO LIBANON MINE TAXI RANK, DROP OFF AND LOAD RETURN USING SAME ROUTE BACK TO BEKKERSDAL
- 7.1.1.3 BEKKERSDAL MAIN TAXI RANK KHOMO-EA-HLABA (Origin), KLOOF MINE TAXI RANK (Destination) -GWRDMGWTS0536(1000141001GX00050384)FROM BEKKERSDAL MAIN RANK, LOAD, TURN LEFT INTO KHOMO-EA-HLABA STREET, PROCEED AND TURN LEFT INTO R28, TURN RIGHT INTO N12, THEN TURN LEFT INTO ROAD PASSING GLENHARVIE, THEN TURN LEFT INTO PRIVATE ROAD LEADING STRAIGHT TO KLOOF MINE TAXI RANK, DROP OFF AND LOAD AND RETURN BACK SAME ROUTE
- 7.1.1.3 WESTONARIA MAIN TAXI RANK (DAVIES STREET) (Origin), WESTERN AREAS MINE MAIN TAXI RANK (Destination) - GPWRDMGWTS0508(1000141001GV00050381)FROM WESTONARIA DAVIES STREET RANK, LOAD, PROCEED INTO PRESIDENT STREET, PROCEED INTO VAN RIEBECK STREET, PROCEED INTO NEPTUNUS STREET, THEN TURN RIGHT INTO R28, PROCEED AND TURN LEFT INTO N12, THEN TURN RIGHT INTO A PRIVATE ROAD LEADING STRAIGHT TO WESTERN AREAS MINE TAXI RANK, DROP OFF AND LOAD AND RETURN THE SAME ROUTE.
- 7.1.1.3 BEKKERSDAL MAIN TAXI RANK KHOMO-EA-HLABA (Origin), POORTJIE MAIN TAXI RANK (Destination) -GPWRDMGWTS0516(1000141001H000050380)FROM BEKKERSDAL MAIN RANK KHOMO-EA-HLABA STREET, LOAD, TURN LEFT INTO R28, PROCEED PAST SIMUNYE SETTLEMENT, PROCEED PASS FOUR WAY STOP, PROCEED ALONG R28 TO ENGEN GARAGE, DROP OFF AND PICK UP, THEN PROCEED STRAIGHT ALONG A ROAD LEADING TO VEREENIGING THEN TURN LEFT INTO A ROAD LEADING TO POORTJIE TAXI RANK, DROP OFF AND LOAD AND RETURN THE SAME ROUTE.
- 7.1.1.3 BEKKERSDAL MAIN TAXI RANK KHOMO-EA-HLABA (Origin), LEEUDOORN MINE TAXI RANK (Destination) -GPWRDMGWTS0533(1000141001GY00050382)FROM BEKKERSDAL MAIN RANK, LOAD, TURN LEFT INTO KHOMO-EA-HLABA STREET, PROCEED AND TURN LEFT INTO R28, THEN TURN RIGHT INTO N12, TURN LEFT INTO PRIVATE ROAD PASSING GLENHARVIE, THEN TURN RIGHT INTO LEEUDORN MINE TAXI RANK, DROP OFF AND LOAD. AND RETURN SAME ROUTE
- 7.1.1.3 BEKKERSDAL MAIN TAXI RANK KHOMO-EA-HLABA (Origin), LIBANON MINE TAXI RANK (Destination) -GPWRDMGWTS0513(1001H51001GZ00050376)FROM BEKEKRSDAL MAIN RANK, LOAD, TURN LEFT INTO KHOMO-EA-HLABA STREET, PROCEED TO R28 ROAD,TURN LEFT INTO R28, TURN RIGHT INTO VANDERBIJL STREET, TURN LEFT AND PROCEED OVER THE RAIL-WAY CROSSING THEN TURN RIGHT AND LEFT THEN PROCEED STRAIGHT AND TURN RIGHT INTO BRIDGES STREET, PROCEED STRAIGHT TO LIBANON MINE TAXI RANK, DROP OFF AND LOAD RETURN USING SAME ROUTE BACK TO BEKKERSDAL

1) AOGPGP0110132 2) A SIBEKO 6604105356086 4	3) 1376 MOKOME STR, BEKKERSDAL, WESTONARIA, 1780 GREATER WESTONARIA TRANSPORT SERVICES
4) not available New OL6)	5) 1 x 14 (Seating) Gazette Number: WR30 (18 Apr 2012)

7.1.) Proposed List of Routes

7.1.1.) Minibus taxi-type service

7.1.1.1. WESTONARIA MAIN TAXI RANK (DAVIES STREET) (Origin), WESTERN AREAS MINE MAIN TAXI RANK (Destination) - GPWRDMGWTS0508(1000141001GV00050381)FROM WESTONARIA DAVIES STREET RANK, LOAD, PROCEED INTO PRESIDENT STREET, PROCEED INTO VAN RIEBECK STREET, PROCEED INTO NEPTUNUS STREET, THEN TURN RIGHT INTO R28, PROCEED AND TURN LEFT INTO N12, THEN TURN RIGHT INTO A PRIVATE ROAD LEADING STRAIGHT TO WESTERN AREAS MINE TAXI RANK, DROP OFF AND LOAD AND RETURN THE SAME ROUTE.

- 7.1.1.2. BEKKERSDAL MAIN TAXI RANK KHOMO-EA-HLABA (Origin), POORTJIE MAIN TAXI RANK (Destination) -GPWRDMGWTS0516(1000141001H000050380)FROM BEKKERSDAL MAIN RANK KHOMO-EA-HLABA STREET, LOAD, TURN LEFT INTO R28, PROCEED PAST SIMUNYE SETTLEMENT, PROCEED PASS FOUR WAY STOP, PROCEED ALONG R28 TO ENGEN GARAGE, DROP OFF AND PICK UP, THEN PROCEED STRAIGHT ALONG A ROAD LEADING TO VEREENIGING THEN TURN LEFT INTO A ROAD LEADING TO POORTJIE TAXI RANK, DROP OFF AND LOAD AND RETURN THE SAME ROUTE.
- 7.1.1.3. BEKKERSDAL MAIN TAXI RANK KHOMO-EA-HLABA (Origin), LEEUDOORN MINE TAXI RANK (Destination) -GPWRDMGWTS0533(1000141001GY00050382)FROM BEKKERSDAL MAIN RANK, LOAD, TURN LEFT INTO KHOMO-EA-HLABA STREET, PROCEED AND TURN LEFT INTO R28, THEN TURN RIGHT INTO N12, TURN LEFT INTO PRIVATE ROAD PASSING GLENHARVIE, THEN TURN RIGHT INTO LEEUDORN MINE TAXI RANK, DROP OFF AND LOAD. AND RETURN SAME ROUTE
- 7.1.1.4. BEKKERSDAL MAIN TAXI RANK KHOMO-EA-HLABA (Origin), LIBANON MINE TAXI RANK (Destination) -GPWRDMGWTS0534(1000141001GZ00050383)FROM BEKEKRSDAL MAIN RANK, LOAD, TURN LEFT INTO KHOMO-EA-HLABA STREET, PROCEED AND TURN LEFT INTO R28, TURN RIGHT INTO VANDERBIJL STREET, TURN LEFT AND PROCEED OVER RAILWAY LINE, TURN RIGHT INTO BRIDGES STREET, THEN PROCEED STRAIGHT TO LIBANON MINE TAXI RANK, DROP OFF AND LOAD RETURN USING SAME ROUTE BACK TO BEKKERSDAL
- 7.1.1.5. BEKKERSDAL MAIN TAXI RANK KHOMO-EA-HLABA (Origin), KLOOF MINE TAXI RANK (Destination) -GWRDMGWTS0536(1000141001GX00050384)FROM BEKKERSDAL MAIN RANK, LOAD, TURN LEFT INTO KHOMO-EA-HLABA STREET, PROCEED AND TURN LEFT INTO R28, TURN RIGHT INTO N12, THEN TURN LEFT INTO ROAD PASSING GLENHARVIE, THEN TURN LEFT INTO PRIVATE ROAD LEADING STRAIGHT TO KLOOF MINE TAXI RANK, DROP OFF AND LOAD AND RETURN BACK SAME ROUTE
- 7.1.1.6. BEKKERSDAL MAIN TAXI RANK KHOMO-EA-HLABA (Origin), CARLETONVILLE MAIN TAXI RANK (Destination) -GPWRDMGWTS0535(10001410000M10050385)FROM BEKKERSDAL MAIN RANK, LOAD, TURN LEFT INTO KHOMO-EA-HLABA STREET, PROCEED AND TURN LEFT INTO R28, PROCEED TILL FOUR-WAY STOP (JHB-POTCH), TURN RIGHT INTO N12 WEST, PROCEED AND TURN RIGHT INTO R501, PROCEED UNTIL FOUR-WAY STOP, TURN RIGHT INTO ADNEW STREET, PROCEED OVER RAILWAY LINE INTO AGATE STREET, PROCEED ACROSS ANNAN ROAD, PROCEED INTO ONXY AVENUE, THEN TURN LEFT INTO CARLETONVILLE TAXI RANK, DROP OFF AND LOAD AND BACK THE SAME ROUTE
- 7.1.1.7. BEKKERSDAL MAIN TAXI RANK KHOMO-EA-HLABA (Origin), ELISBURG MINE TAXI RANK (Destination) -GPWRDMGWTS0537(1000141001GW00050386)FROM BEKKERSDAL MAIN RANK, LOAD, TURN LEFT INTO KHOMO-EA-HLABA STREET, PROCEED AND TURN LEFT INTO R28,TURN RIGHT INTO N12, PROCEED STRAIGHT UNTIL TURNING RIGHT INTO ROAD PASSING HILLSHAVEN, TURN LEFT INTO ROAD LEADING TO ELISBURG MINE TAXI RANK, DROP OFF AND LOAD AND RETURN BACK TO BEKKERSDAL PASS WESTONARIA
- 7.1.1.8. BEKKERSDAL MAIN TAXI RANK KHOMO-EA-HLABA (Origin), VENTERSPOST AND TOWNSHIP PICK UP POINT NEXT TO POST OFFICE (Destination) - GPWRDMGWTS0532(1000141001H100050387)FROM BEKKERSDAL MAIN RANK, LOAD, TURN LEFT INTO KHOMO-EA-HLABA STREET, PROCEED STRAIGHT AND PASS THE R28, TURN RIGHT INTO A ROAD LEADING TO VENTERSPOST, PROCEED AND DROP OFF AT STOP SIGN, TURN RIGHT INTO VENTERSPOST PRIVATE ROAD, PROCEED AND ENTER VENTERSPOST TOWNSHIP TEMPORARY TAXI RANK NEXT TO POST OFFICE, DROP OFF AND LOAD. RETURN BACK THE SAME ROUTE
- 7.1.1.9. BEKKERSDAL MAIN TAXI RANK KHOMO-EA-HLABA (Origin), LERATON HOSPITAL TAXI RANK (Destination) -GPWRDMGWTS0531(1000141001H910050388)FROM BEKKERSDAL MAIN RANK, LOAD, TURN LEFT INTO KHOMO-EA-HLABA STREET, TURN LEFT INTO PANYA-PANYA STREET, PROCEED TO THE NORTH WEST EXIT, TURN RIGHT INTO THE ROAD BETWEEN R28 & R558, THEN STRAIGHT AND TURN LEFT INTO R559. THEN STRAIGHT AND PASS A FOURWAY STOP, AND LEFT INTO LERATONG HOSPITAL MAIN TAXI RANK, DROP OFF AND LOAD. AND RETURN SAME ROUTE
- 7.1.1.1 BEKKERSDAL MAIN TAXI RANK KHOMO-EA-HLABA (Origin), COOKE 1, 2,3 & DOORNKOP MINE TAXI RANK (Destination) - GPWRDMGWTS0530(1000141001HA10050389)FROM BEKKERSDAL MAIN RANK, LOAD, TURN LEFT INTO KHOMO-EA-HLABA STREET, TURN LEFT INTO PANYA-PANYA STREET, THEN PROCEED TOWARDS THE NORTH-WEST, EXIT INTO THE ROAD BETWEEN R28 & R559, THEN TURN RIGHT INTO COOKE 2 MINE RANK, DROP OFF AND LOAD, PROCEED TO COOKE 3 MINE RANK, DROP OFF AND LOAD,PROCEED TO COOKE 1 MINE 20

RANK, DROP OFF AND LOAD, RETURN BACK TO R559, PROCEED AND TURN LEFT INTO R558, PROCEED AND RETURN THE SAME ROUTE TO BEKKERSDAL

- 7.1.1.1 BEKKERSDAL MAIN TAXI RANK KHOMO-EA-HLABA (Origin), LENASIA & BARA MAIN TAXI RANK (STATRADE ROUTE MALL) (Destination) - GPWRDMGWTS0521(1000141001H200050390)FROM BEKKERSDAL MAIN RANK, RIGHT INTO KHOMO-EA-HLABA STREET, LOAD, THEN TURN LEFT INTO R28, THEN TURN LEFT INTO N12 LEADING TO JOHANNESBURG, THEN TURN RIGHT INTO R558 LEADING TO LENASIA, THEN TURN LEFT AND PROCEED OVER THE RAILWAY CROSSING, PROCEED TO MAIN RANK TRADE ROUTE MALL, DROP OFF, THEN BACK TO N12 LEADING TO JOHANNESBURG, THEN TURN LEFT INTO OLD POTCHEFSTROOM ROAD, STRAIGHT, PASS PROTEA GARDENS MALL, DROP OFF, PROCEED TO MOROKA POLICE STATION, DROP OFF ALONG THE ROAD, PROCEED TO PIMVILLE, DROP OFF, PROCEED TO BARAGWANATH TAXI RANK, DROP OFF AND LOAD AND RETURN THE SAME ROUTE.
- 7.1.1.1 BEKKERSDAL MAIN TAXI RANK KHOMO-EA-HLABA (Origin), WESTERN AREAS MINE MAIN TAXI RANK (Destination) - GPWRDMGWTS0517(1000141001GV00050391)FROM BEKKERSDAL MAIN RANK KHOMO-EA-HLABA STREET, LOAD, TURN LEFT INTO R28 PROCEED, PROCEED PAST SIMUNYE SETTLEMENT, PROCEED TO FOUR WAY STOP, DROP OFF AND LOAD THEN TURN LEFT INTO N12, THEN TURN RIGHT INTO A PRIVATE ROAD LEADING STRAIGHT TO WESTERN AREAS MINE TAXI RANK, DROP OFF AND LOAD AND RETURN THE SAME ROUTE
- 7.1.1.1 BEKKERSDAL MAIN TAXI RANK KHOMO-EA-HLABA (Origin), WESTONARIA MAIN TAXI RANK (EDWARD STREET) (Destination) - GPWRDMGWTS0505(1000141001GU00050392)FROM BEKKERSDAL MAIN TAXI RANK, LOAD, TURN RIGHT INTO KHOMO-EA-HLABA STREET, PROCEED AND TURN LEFT INTO R28, PROCEED AND TURN RIGHT INTO VAN DER BEIJL STREET. DROP OFF AND PICK UP, PROCEED TO GRINAKER, DROP OFF AND PICK UP, THEN TURN LEFT TO RAILWAY CROSSING, THEN TURN RIGHT INTO INDUSTRIAL AREA INTO DARFCALL STREET, PROCEED AND TURN LEFT INTO EDWARD AVENUE, PROCEED AND TURN RIGHT INTO THE WESTONARIA EDWARD STREET TAXI RANK. DROP OFF AND LOAD.

RETURN THE SAM EROUTE

ALTERNATIVELY: FROM R28, DROP OFF AT REAKAGA ROAD, PROCEED AND TURN BACK INTO EDWARD STREET, PROCEED ON EDWARD AND DROP OFF ALONG THE ROAD, PROCEED UNTIL YOU EBTER THE WESTONARION EDWARD STREET TAXI RANK

- 7.1.1.1 BEKKERSDAL MAIN TAXI RANK KHOMO-EA-HLABA (Origin), CARLETONVILLE MAIN TAXI RANK (Destination) -GPWRDMGWTS0529(10001410000M10050393)FROM BEKKERSDAL TAXI RANK ON KHOMO-EA-HLABA STREET, LOAD, TURN LEFT INTO R28, PROCEED PAST SIMUNYE SETTLEMENT UNTIL FOURWAY STOP (JOHANNESBURG-POTCHEFSTROOM). TURN RIGHT INTO N12 WEST, PROCEED AND TURN RIGHT INTO R501, PROCEED TO COROBRICK, DROP OFF, PROCEED TO EAST-DRIEFONTEIN ROAD, DROP OFF, PROCEED TO WEST-DRIEFONTEIN ROAD, DROP OFF, PROCEED TO FOURWAY STOP, TURN RIGHT INTO AGNEW ROAD, PROCEED OVER RAILWAY LINE INTO AGATE STREET, PROCEED PASS ANNAN ROAD, THEN TURN INTO ONXY AVENUE, AND THEN TURN LEFT INTO CARLETONVILLE TAXI RANK, DROP OFF AND LOAD AND BACK THE SAME ROUTE
- 7.1.1.1 BEKKERSDAL MAIN TAXI RANK KHOMO-EA-HLABA (Origin), JOHANNESBURG WANDERES MAIN RANK (Destination) - GPWRDMGWTS0524(1000141001H600050394)FROM BEKKERSDAL TAXI RANK, LOAD, PROCEED INTO KHOMO-EA-HLABA STREET, PROCEED PASS BEKKERSDAL WEST CLINIC UNTIL STOP SIGN, TURN RIGHT INTO R28. AT THE FOUR-WAY STOP, TURN LEFT INTO N12, PROCEED PASS ZUURBEKOM GARAGE, DROP OFF AND PICK UP, PROCEED TO LENZ N12 ROBOT, DROP OFF ALONG THE ROAD, PROCEED PASS THE SOWETO TURN-OFF, PROCEED ON N12, TURN LEFT INTO M2 EAST AND THEN TURN INTO RISSIK STREET. TURN RIGHT INTO BREE STREET AND THEN TURN LEFT INTO WANDERERS STREET, PROCEED AND ENTER WANDERES TAXI RANK. DROP OFF AND LOAD AND BACK THE SAME ROUTE.
- 7.1.1.1 BEKKERSDAL MAIN TAXI RANK KHOMO-EA-HLABA (Origin), MACHAENENG TAXI RANK (Destination) -GPWRDMGWTS0547(1000141001H800050395)FROM BEKKERSDAL TAXI RANK, LOAD, TURN LEFT INTO KHOMO-EA-HLABA STREET, PROCEED AND TURN LEFT INTO R28 TO VEREENIGING, PROCEED AND PASS THE JHB-POTCH FOUR-WAY STOP. PROCEED ON R28 AND TURN LEFT INTO GOLDEN HIGHWAY, AND TURN RIGHT INTO EVATON. COLLECT HAWKERS FROM THE FOLLOWING ADDRESS – 293 AVENDAL RD, 276 BATES ROAD, 293 WEST ROAD, 380 AVONDAL ROAD, 277 AVONDAL RD BACK THE SAME ROUTE
- 7.1.1.1 WESTONARIA MAIN TAXI RANK (FORGES STREET) (Origin), RANDFONTEIN STATION MAIN TAXI RANK

(Destination) - GPWRDMGWTS0501(1001GT1001G110050397)FROM WESTONARIA FORBES STREET MAIN TAXI RANK, LOAD, PROCEED INTO FORBES STREET, PROCEED INTO BOTHA STREET, PROCEED TO EDWARD STREET, PROCEED INTO R28, DROP-OFF AND LOAD NEXT TO SEGAETSHO ROAD, PROCEED TO NGQONYELA STREET, DROP -OFF AND PICK UP, PROCEED TO FOUR WAYS STOP, DROP OFF, PROCEED TO RANDFONTEIN MAIN REEF ROAD AND THEN TURN LEFT INTO TWEEDE STREET, TURN RIGHT INTO VILLAGE STREET, DROP OFF, PROCEED TO SUTHERLAND STREET, TURN RIGHT INTO RANDFONTEIN STATION MAIN TAXI RANK, DROP OFF AND LOAD.

RETURN THE SAME ROUTE

- 7.1.1.1 BEKKERSDAL MAIN TAXI RANK KHOMO-EA-HLABA (Origin), RANDFONTEIN STATION MAIN TAXI RANK (Destination) - GPWRDMGWTS0525(1000141001G110050398)FROM KHOMO-EA-HLABA STREET, LOAD, TURN RIGHT INTO R28 TO RANDFONTEIN, PROCEED TO PELZVALLEY ROAD, DROP OFF AND PICK UP ALONG THE ROAD, PROCEED TO SEGAETSHO ROAD, DROP OFF AND PICK UP, PROCEED TO NGQONYELA STREET, DROP OFF AND PICK UP, PROCEED TO FOUR WAY STOP, DROP OFF, PROCEED TO RANDFONTEIN MAIN REEF ROAD, TURN LEFT INTO TWEEDE STREET, AND TURN RIGHT INTO VILLAGE STREET, DROP OFF, PROCEED TO SUTHERLAND STREET, TURN LEFT AND ENTER RANDFONTEIN STATION MAIN TAXI RANK, DROP OFF AND LOAD AND RETURN SAME ROUTE.
- 7.1.1.1 WESTONARIA MAIN TAXI RANK (DAVIES STREET) (Origin), LEEUDOORN MINE TAXI RANK (Destination) -GPWRDMGWTS0512(1000VO1001GY00050399)FROM WESTONARIA DAVIES STREET MAIN RANK, LOAD, TURN LEFT INTO PRESIDENT STEIN STREET, PROCEED AND TURN RIGHT INTO VAN BIEBEEK STREET, TURN RIGHT INTO JAN BLIGNAUT ROAD, PROCEED AND JOIN N12 LEADING TO POTCEFSTROOM, THEN TURN LEFT INTO A PRIVATE ROAD, DROP OFF AND LOAD, PROCEED PASS GLENHARVIE, THEN TURN RIGHT INTO A PRIVATE ROAD LEADING TO LEEUDORN MINE TAXI RANK, DROP OFF AND LOAD AND RETURN THE SAME ROUTE
- 7.1.1.2 WESTONARIA MAIN TAXI RANK (DAVIES STREET) (Origin), POORTJIE MAIN TAXI RANK (Destination) -GPWRDMGWTS0515(1000VO1001H000050400)FROM WESTONARIA DAVIES STREET RANK, LOAD, PROCEED INTO PRESIDENT STREET, PROCEED INTO NEPTUNUS STREET, THEN TURN RIGHT INTO R28, PROCEED PASS FOUR WAY STOP, ALONG R28 DROP OFF, PROCEED TO ENGEN GARAGE DROP OFF AND PICK UP, PROCEED TO JACHFONTEIN, DROP OFF AND PICK UP, PROCEED AND TURN LEFT INTO A ROAD LEADING TO POORTJIE MAIN RANK, DROP OFF AND LOAD AND RETURN THE SAME ROUTE
- 7.1.1.2 BEKKERSDAL MAIN TAXI RANK KHOMO-EA-HLABA (Origin), WESTERN AREAS MINE MAIN TAXI RANK (Destination) - GPWRDMGWTS0538(1000VO1001GV00050401)FROM BEKKERSDAL MAIN TAXI RANK, LOAD, TURN LEFT INTO KHOMO-EA-HLABA STREET, TURN LEFT INTO R28, PROCEED PAST SIMUNYE SETTLEMENT, TURN LEFT INTO N12, THEN TURN RIGHT INTO PRIVATE ROAD LEADING TO WESTERN AREAS MINE TAXI RANK, DROP OFF AND LOAD. AND RETURN THE SAME ROUTE
- 7.1.1.2 WESTONARIA MAIN TAXI RANK (DAVIES STREET) (Origin), ELISBURG MINE TAXI RANK (Destination) -GPWRDMGWTS0509(1000VO1001GW00050402)FROM WESTONARIA DAVIES STREET RANK, LOAD, PROCEED INTO PRESIDENT STREET, PROCEED INTO VAN RIEBEECK STREET, PROCEED INTO NEPTUNUS STREET, THEN TURN RIGHT INTO R28, PROCEED PASS FOUR WAY STOP, DROP OFF AND PICK UP ALONG R28, PROCEED INTO R28 ROAD LEADING TO VEREENIGING, THEN TURN RIGHT INTO A PRIVATE ROAD PASSING HILLSHAVEN, DROP OFF AND PICK UP, THEN PROCEED INTO D1520 ROAD, TURN LEFT INTO A PRIVATE ROAD LEADING TO ELISBURG MINE TAXI RANK. DROP OFF AND LOAD AND RETURN THE SAME ROUTE.
- 7.1.1.2 WESTONARIA MAIN TAXI RANK (DAVIES STREET) (Origin), LENASIA & BARA STATION MAIN TAXI RANK (TRADE ROUTE MALL) (Destination) - GPWRDMGWTS0522(1000VO1001H300050403)FROM WESTONARIA DAVIES STREET RANK, LOAD, PROCEED INTO PRESIDENT STREET, PROCEED INTO VAN RIEBEECK STREET, PROCEED INTO NEPUTUNUS STREET, TURN RIGHT INTO R28, THEN LEFT INTO N12, PROCEED TO ZUURBEKOM GARAGE, DROP OFF AND LOAD, PROCEED INTO R558, LEADING TO LENASIA, PROCEED OVER THE RAILWAY CROSSING, PROCEED TO TRADE ROUTE MALL MAIN RANK, DROP OFF BACK, RETURN BACK TO N12 LEADING TO JOHANNESBURG, THEN TURN LEFT INTO OLD POTCHEFSTROOM ROAD, PROCEED TO PROTEA GARDEN MALL, DROP OFF, PROCEED TO MOROKA POLICE STATION, DROP OFF ALONG THE ROAD, PROCEED TO PIMVILLE, DROP OFF ALONG THE ROAD, PROCEED TO BARAGWANATH TAXI RANK, DROP OFF AND LOAD.
 - AND RETURN THE SAME ROUTE
- 7.1.1.2 WESTONARIA MAIN TAXI RANK (DAVIES STREET) (Origin), KLOOF MINE TAXI RANK (Destination) -GPWRDMGWTS0510(1000VO1001GX00050404)FROM WESTONARIA DAVIES STREET TAXI RANK, LOAD, TURN LEFT INTO PRESIDENT STYN STREET, TURN RIGHT INTO VAN RIEBEECK STREET, TURN RIGHT INTO JAN BLIGNAUT STREET, THEN TURN RIGHT INTO N12 LEADING TO POTCHEFSTROOM, THEN TURN LEFT INTO A PRIVATE ROAD, DROP OFF AND PICK UP, TURN LEFT INTO BURNSKLOOF DRIVE, DROP OFF NEXT TO TOTAL 22

GARAGE, PROCEED AND TURN LEFT INTO WATERKLOOF STREET, PROCEED PASS FOURWAY STOP, TURN RIGHT INTO BLOMSKLOOF DRIVE, PROCEED AND DROP OFF AND PICK UP AT SPAR, PROCEED AND TURN RIGHT INTO DE VILLIERSKLOOF STREET, DROP OFF, PROCEED AND TURN LEFT INTO PROTEA AVENUE, DROP OFF, TURN BACK AT PINE STREET AND RETURN ALONG PROTEA AVENUE, TURN LEFT INTO GLENHARVIE ROAD, PROCEED PASS KLOOF MINE MAIN OFFICES, PROCEED AND TURN LEFT NEXT TO THE KLOOF OLD POST OFFICES, PROCEED AND TURN RIGHT INTO THE MINE MAIN GATE, PROCEED INTO THE MINE TAXI RANK, DROP OFF AND LOAD.RETURN THE SAME ROUTE

- 7.1.1.2 WESTONARIA MAIN TAXI RANK (DAVIES STREET) (Origin), RANDFONTEIN STATION MAIN TAXI RANK (Destination) - GPWRDMGWTS0526(1001GT1001G110050407)FROM FORBES STREET TAXI RANK, LOAD, PROCEED INTO FORBES STREET, PROCEED INTO BOTHA STREET, PROCEED UP TO EDWARDS STREET, TURN RIGHT INTO R28, PROCEED TO PEZVALLEY ROAD, DROP OFF, PROCEED TO SEGAETSHO ROAD DROP OFF, PROCEED TO NGQONYELA STREET, DROP OFF, PROCEED TO FOUR-WAY STOP, DROP OFF, PROCEED TO MAIN REEF ROAD IN RANDFONTEIN, TURN LEFT INTO TWEEDE STREET, TURN RIGHT INTO VILLAGE STREET, DROP OFF, PROCEED TO SUTHERLAND STREET, TURN LEFT INTO RANDFONTEIN STATION TAXI RANK, DROP OFF AND LOAD AND RETURN THE SAME ROUTE.
- 7.1.1.2 BEKKERSDAL MAIN TAXI RANK KHOMO-EA-HLABA (Origin), LEEUDOORN MINE TAXI RANK (Destination) -GPWRDMGWTS0511(1001H51001GY00051613)FROM BEKKERSDAL MAIN TAXI RANK, LOAD, TURN RIGHT INTO KHOMO-EA-HLABA STREET, PROCEED TO R28 ROAD, TURN LEFT INTO R28, THEN TURN RIGHT INTO N12, LEADING TO POTCHEFSTROOM, THEN TURN LEFT INTO A PRIVATE ROAD, DROP OFF AND LOAD, PROCEED PASS GLENHARVIE, THEN TURN RIGHT INTO A PRIVATE ROAD LEADING TO LEEUDORN MINE TAXI RANK DROP OFF AND LOAD AND RETURN THE SAME ROUTE.
- 7.1.1.2 WESTONARIA MAIN TAXI RANK (EDWARD STREET) (Origin), COOKE 3 MINE TAXI RANK (Destination) -GPWRDMGWTS0527(1001GU1001HB10050405)FROM WESTONARIA EDWARD STREET MAIN TAXI RANK, LOAD, TURN RIGHT FORBES STREET, PROCEED AND TURN LEFT INTO VAN REEBIEK STREET, TURN LEFT INTO NEPTUNUS STREET, TURN RIGHT INTO R28, TURN LEFT INTO N12, PROCEED PASS SIMUNYE EXT 4, TURN LEFT INTO COOK SECTION PRIVATE RD, PROCEED ACROSS RAILWAY LINE, PROCEED AND ENTER COOK 3 MINE TAXI RANK, DROP OFF AND LOAD. RETURN THE SAME ROUTE
- 7.1.1.2 WESTONARIA MAIN TAXI RANK (DAVIES STREET) (Origin), VENTERSPOST AND TOWNSHIP PICK UP POINT NEXT TO POST OFFICE (Destination) - GPWRDMGWTS0520(1001GU1001H100050406)FROM WESTONARIA FORBES RANK, LOAD, TURN LEFT INTO FORBES STREET, THEN LEFT INTO CONDRINGTON STREET, THEN RIGHT OVER THE RAILWAY CROSSING, PROCEED AND TURN LEFT INTO VANDERBIJL STREET, PROCEED STRAIGHT TO VENTERPOST MINE, DROP OFF AND LOAD, THEN PROCEED TO VENTERPOST TOWNSHIP, DROP OFF AND LOAD. AND RETURN THE SAME ROUTE.
- 7.1.1.2 WESTONARIA MAIN TAXI RANK (DAVIES STREET) (Origin), LIBANON MINE TAXI RANK (Destination) -GPWRDMGWTS0514(1000VO1001GZ00051614)FROM WESTONARIA DAVIES STREET TAXI RANK, LOAD, TURN LEFT INTO PRESIDENT STYN STREET, TURN RIGHT INTO BOTHA STREET WHICH JOINS BRIDGES STREET, THEN PROCEED STRAIGHT TO LIBANON MINE TAXI RANK. DROP OFF AND LOAD. AND RETURN THE SAME ROUTE
- 7.1.1.3 WESTONARIA MAIN TAXI RANK (DAVIES STREET) (Origin), CARLETONVILLE MAIN TAXI RANK (Destination) -GPWRDMGWTS0528(1000VO10000M10051617)FROM DAVIES STREET TAXI RANK, LOAD, PROCEED INTO ALLEN STREET, TURN RIGHT INTO BOTHA STREET, TURN LEFT INTO LIBANON GOLD MINE PRIVATE ROAD, THEN TURN RIGHT INTO N12 (JOHANNESBURG-POTCHEFSTROOM ROAD), THEN TURN RIGHT INTO R501, PROCEED PASS COROBRICK, DROP OFF, PROCEED TO EAST-DRIEFONTEIN ROAD, DROP OFF, PROCEED TO WEST-DRIEFONTEIN ROAD, DROP OFF, PROCEED TO FOUR WAY STOP, TURN INTO AGNEW STREET, PROCEED OVER RAILWAY LINE INTO AGATE STREET,PROCEED PASS ANNAN ROAD, THEN TURN INTO ONYX AVENUE, THEN TURN LEFT INTO CARLETONVILLE TAXI RANK, DROP OFF AND LOAD. AND BACK SAME ROUTE.
- 7.1.1.3 BEKKERSDAL MAIN TAXI RANK KHOMO-EA-HLABA (Origin), LIBANON MINE TAXI RANK (Destination) -GPWRDMGWTS0513(1001H51001GZ00050376)FROM BEKEKRSDAL MAIN RANK, LOAD, TURN LEFT INTO KHOMO-EA-HLABA STREET, PROCEED TO R28 ROAD,TURN LEFT INTO R28, TURN RIGHT INTO VANDERBIJL STREET, TURN LEFT AND PROCEED OVER THE RAIL-WAY CROSSING,THEN TURN RIGHT AND LEFT THEN PROCEED STRAIGHT AND TURN RIGHT INTO BRIDGES STREET, PROCEED STRAIGHT TO LIBANON MINE TAXI RANK, DROP OFF AND LOAD RETURN USING SAME ROUTE BACK TO BEKKERSDAL
- 7.1.1.3 BEKKERSDAL MAIN TAXI RANK KHOMO-EA-HLABA (Origin), POORTJIE MAIN TAXI RANK (Destination) -

GWRDMGWTS0539(1001H51001H000050377)FROM BEKKERSDAL KHOMO-EA-HLABA TAXI RANK, LOAD, TURN LEFT INTO KHOMO-EA-HLABA STREET, PROCEED AND TURN LEFT INTO R28, PROCEED PASS FOURWAY STOP (JHB-POTCH), PROCEED ON R28 AND ENTER POORTJIE MAIN TAXI RANK, DROP OFF AND LOAD AND BACK USING SAME ROUTE TO BEKKERSDAL VIA WESTONARIA

- 7.1.1.3 BEKKERSDAL MAIN TAXI RANK KHOMO-EA-HLABA (Origin), KLOOF MINE TAXI RANK (Destination) -GPWRDMGWTS0519(1001H51001GX00050378)FROM BEKKERSDAL MAIN RANK INTO KHOMO-EA-HLABA STREET, LOAD, TURN LEFT INTO R28, PROCEED PAST SIMUNYE SETTLEMENT INTO FOURWAY STOP, THEN TURN RIGHT INTO N12, PROCEED TILL PROTEA, DROP OFF AND LOAD ALONG THE ROAD, PROCEED TILL LIBANON PRIVATE ROAD, DROP OFF AND PICK UP ALONG THE ROAD, PROCEED AND TURN LEFT INTO GLENHARVIE PRIVATE ROAD, PROCEED AND TURN LEFT INTO BARNSKLOOF DRIVE, DROP OFF AND PICK UP NEXT TO TOTAL GARAGE, PROCEED AND DROP OFF ALONG THE ROAD TILL STOP SIGN, THEN TURN LEFT INTO WATERSKLOOF STREET, PROCEED PASSING FOUR-WAY STOP, TURN RIGHT INTO BLOMSKLOOF STREET, DROP OFF AND PICK UP AT SPAR, PROCEED AND TURN RIGHT INTO DEVILIERS KLOOF STREET, DROP OFF AND PICK UP TILL T-JUNCTION, TURN LEFT INTO PROTEA STREET, PROCEED AND DROP OFF/PICK UP TILL PINE STREET AND RETURN THE SAME ROUTE, TURN LEFT INTO GLENHARVIE/KLOOF PRIVATE ROAD, PROCEED PASS KLOOF MINE OFFICES, DROP OFF AND PICK UP ALONG THE ROAD, PROCEED TO THREE WAY STOP AND TURN LEFT INTO KLOOF MINE TAXI RANK, DROP OFF AND LOAD AND BACK THE SAME ROUTE.
- 7.1.1.3 BEKKERSDAL MAIN TAXI RANK KHOMO-EA-HLABA (Origin), ELISBURG MINE TAXI RANK (Destination) -GPWRDMGWTS0518(1000141001GW00050379)FROM BEKKERSDAL MAIN RANK INTO KHOMO-EA-HLABA STREET, LOAD; PROCEED TO R28 ROAD, TURN LEFT INTO R28, THEN PROCEED STRAIGHT AND CROSS THE FOUR WAY STOP, DROP OFF AND PICK UP, THEN TURN RIGHT INTO A ROAD WHICH PASSES HILLSHAVEN, THEN TURN LEFT INTO A ROAD LEADING TOWARD THE MINE AND TURN LEFT INTO A PRIVATE MINE ROAD LEADING TO ELISBURG MINE RANK AND RETURN THE SAME ROUTE

3) 401 SELOPE THAMA STREET, BEKKERSDAL LOCAION, WESTONARIA, 1779 GREATER WESTONARIA TRANSPORT SERVICES

Gazette Number: WR30 (18 Apr 2012)

1) AOGPGP0110132 2) T.B SITHOLE 3502040184089 7

4) not available New OL

6)

- 7.1.) Proposed List of Routes
- 7.1.1.) Minibus taxi-type service
- 7.1.1.1. BEKKERSDAL MAIN TAXI RANK KHOMO-EA-HLABA (Origin), POORTJIE MAIN TAXI RANK (Destination) -GWRDMGWTS0539(1001H51001H000050377)FROM BEKKERSDAL KHOMO-EA-HLABA TAXI RANK, LOAD, TURN LEFT INTO KHOMO-EA-HLABA STREET, PROCEED AND TURN LEFT INTO R28, PROCEED PASS FOURWAY STOP (JHB-POTCH), PROCEED ON R28 AND ENTER POORTJIE MAIN TAXI RANK, DROP OFF AND LOAD AND BACK USING SAME ROUTE TO BEKKERSDAL VIA WESTONARIA

5) 1 x 13 (Seating)

- 7.1.1.2. BEKKERSDAL MAIN TAXI RANK KHOMO-EA-HLABA (Origin), KLOOF MINE TAXI RANK (Destination) -GPWRDMGWTS0519(1001H51001GX00050378)FROM BEKKERSDAL MAIN RANK INTO KHOMO-EA-HLABA STREET, LOAD, TURN LEFT INTO R28, PROCEED PAST SIMUNYE SETTLEMENT INTO FOURWAY STOP, THEN TURN RIGHT INTO N12, PROCEED TILL PROTEA, DROP OFF AND LOAD ALONG THE ROAD, PROCEED TILL LIBANON PRIVATE ROAD, DROP OFF AND PICK UP ALONG THE ROAD, PROCEED AND TURN LEFT INTO GLENHARVIE PRIVATE ROAD, PROCEED AND TURN LEFT INTO BARNSKLOOF DRIVE, DROP OFF AND PICK UP NEXT TO TOTAL GARAGE, PROCEED AND DROP OFF ALONG THE ROAD TILL STOP SIGN, THEN TURN LEFT INTO WATERSKLOOF STREET, PROCEED PASSING FOUR-WAY STOP, TURN RIGHT INTO BLOMSKLOOF STREET, DROP OFF AND PICK UP AT SPAR, PROCEED AND TURN RIGHT INTO DEVILLIERS KLOOF STREET, DROP OFF AND PICK UP TILL T-JUNCTION, TURN LEFT INTO PROTEA STREET, PROCEED AND DROP OFF/PICK UP TILL PINE STREET AND RETURN THE SAME ROUTE, TURN LEFT INTO GLENHARVIE/KLOOF PRIVATE ROAD, PROCEED PASS KLOOF MINE OFFICES, DROP OFF AND PICK UP ALONG THE ROAD, PROCEED TO THREE WAY STOP AND TURN LEFT INTO KLOOF MINE TAXI RANK, DROP OFF AND LOAD AND BACK THE SAME ROUTE.
- 7.1.1.3. WESTONARIA MAIN TAXI RANK (DAVIES STREET) (Origin), CARLETONVILLE MAIN TAXI RANK (Destination) -GPWRDMGWTS0528(1000VO10000M10051617)FROM DAVIES STREET TAXI RANK, LOAD, PROCEED INTO ALLEN STREET, TURN RIGHT INTO BOTHA STREET, TURN LEFT INTO LIBANON GOLD MINE PRIVATE ROAD, THEN TURN RIGHT INTO N12 (JOHANNESBURG-POTCHEFSTROOM ROAD), THEN TURN RIGHT INTO R501, PROCEED PASS COROBRICK, DROP OFF, PROCEED TO EAST-DRIEFONTEIN ROAD, DROP OFF, PROCEED TO

WEST-DRIEFONTEIN ROAD, DROP OFF, PROCEED TO FOUR WAY STOP, TURN INTO AGNEW STREET, PROCEED OVER RAILWAY LINE INTO AGATE STREET, PROCEED PASS ANNAN ROAD, THEN TURN INTO ONYX AVENUE, THEN TURN LEFT INTO CARLETONVILLE TAXI RANK, DROP OFF AND LOAD. AND BACK SAME ROUTE.

- 7.1.1.4. WESTONARIA MAIN TAXI RANK (DAVIES STREET) (Origin), LIBANON MINE TAXI RANK (Destination) -GPWRDMGWTS0514(1000VO1001GZ00051614)FROM WESTONARIA DAVIES STREET TAXI RANK, LOAD, TURN LEFT INTO PRESIDENT STYN STREET, TURN RIGHT INTO BOTHA STREET WHICH JOINS BRIDGES STREET, THEN PROCEED STRAIGHT TO LIBANON MINE TAXI RANK. DROP OFF AND LOAD. AND RETURN THE SAME ROUTE
- 7.1.1.5. WESTONARIA MAIN TAXI RANK (DAVIES STREET) (Origin), VENTERSPOST AND TOWNSHIP PICK UP POINT NEXT TO POST OFFICE (Destination) - GPWRDMGWTS0520(1001GU1001H100050406)FROM WESTONARIA FORBES RANK, LOAD, TURN LEFT INTO FORBES STREET, THEN LEFT INTO CONDRINGTON STREET, THEN RIGHT OVER THE RAILWAY CROSSING, PROCEED AND TURN LEFT INTO VANDERBIJL STREET, PROCEED STRAIGHT TO VENTERPOST MINE, DROP OFF AND LOAD, THEN PROCEED TO VENTERPOST TOWNSHIP, DROP OFF AND LOAD. AND RETURN THE SAME ROUTE.
- 7.1.1.6. WESTONARIA MAIN TAXI RANK (DAVIES STREET) (Origin), RANDFONTEIN STATION MAIN TAXI RANK (Destination) - GPWRDMGWTS0526(1001GT1001G110050407)FROM FORBES STREET TAXI RANK, LOAD, PROCEED INTO FORBES STREET, PROCEED INTO BOTHA STREET, PROCEED UP TO EDWARDS STREET, TURN RIGHT INTO R28, PROCEED TO PEZVALLEY ROAD, DROP OFF, PROCEED TO SEGAETSHO ROAD DROP OFF, PROCEED TO NGQONYELA STREET, DROP OFF, PROCEED TO FOUR-WAY STOP, DROP OFF, PROCEED TO MAIN REEF ROAD IN RANDFONTEIN, TURN LEFT INTO TWEEDE STREET, TURN RIGHT INTO VILLAGE STREET, DROP OFF, PROCEED TO SUTHERLAND STREET, TURN LEFT INTO RANDFONTEIN STATION TAXI RANK, DROP OFF AND LOAD AND RETURN THE SAME ROUTE.
- 7.1.1.7. BEKKERSDAL MAIN TAXI RANK KHOMO-EA-HLABA (Origin), LEEUDOORN MINE TAXI RANK (Destination) -GPWRDMGWTS0511(1001H51001GY00051613)FROM BEKKERSDAL MAIN TAXI RANK, LOAD, TURN RIGHT INTO KHOMO-EA-HLABA STREET, PROCEED TO R28 ROAD, TURN LEFT INTO R28, THEN TURN RIGHT INTO N12, LEADING TO POTCHEFSTROOM, THEN TURN LEFT INTO A PRIVATE ROAD, DROP OFF AND LOAD, PROCEED PASS GLENHARVIE, THEN TURN RIGHT INTO A PRIVATE ROAD LEADING TO LEEUDORN MINE TAXI RANK DROP OFF AND LOAD AND RETURN THE SAME ROUTE.
- 7.1.1.8. WESTONARIA MAIN TAXI RANK (DAVIES STREET) (Origin), ELISBURG MINE TAXI RANK (Destination) -GPWRDMGWTS0509(1000VO1001GW00050402)FROM WESTONARIA DAVIES STREET RANK, LOAD, PROCEED INTO PRESIDENT STREET, PROCEED INTO VAN RIEBEECK STREET, PROCEED INTO NEPTUNUS STREET, THEN TURN RIGHT INTO R28, PROCEED PASS FOUR WAY STOP, DROP OFF AND PICK UP ALONG R28, PROCEED INTO R28 ROAD LEADING TO VEREENIGING, THEN TURN RIGHT INTO A PRIVATE ROAD PASSING HILLSHAVEN, DROP OFF AND PICK UP, THEN PROCEED INTO D1520 ROAD, TURN LEFT INTO A PRIVATE ROAD LEADING TO ELISBURG MINE TAXI RANK. DROP OFF AND LOAD AND RETURN THE SAME ROUTE.
- 7.1.1.9. WESTONARIA MAIN TAXI RANK (DAVIES STREET) (Origin), LENASIA & BARA STATION MAIN TAXI RANK (TRADE ROUTE MALL) (Destination) GPWRDMGWTS0522(1000VO1001H300050403)FROM WESTONARIA DAVIES STREET RANK, LOAD, PROCEED INTO PRESIDENT STREET, PROCEED INTO VAN RIEBEECK STREET, PROCEED INTO NEPUTUNUS STREET, TURN RIGHT INTO R28, THEN LEFT INTO N12, PROCEED TO ZUURBEKOM GARAGE, DROP OFF AND LOAD, PROCEED INTO R558, LEADING TO LENASIA, PROCEED OVER THE RAILWAY CROSSING, PROCEED TO TRADE ROUTE MALL MAIN RANK, DROP OFF BACK, RETURN BACK TO N12 LEADING TO JOHANNESBURG, THEN TURN LEFT INTO OLD POTCHEFSTROOM ROAD, PROCEED TO PROTEA GARDEN MALL, DROP OFF, PROCEED TO MOROKA POLICE STATION, DROP OFF ALONG THE ROAD, PROCEED TO PROCEED TO PINVILLE, DROP OFF ALONG THE ROAD, PROCEED TO BARAGWANATH TAXI RANK, DROP OFF AND LOAD. AND RETURN THE SAME ROUTE

AND RETURN THE SAME ROUTE

- 7.1.1.1 WESTONARIA MAIN TAXI RANK (EDWARD STREET) (Origin), COOKE 3 MINE TAXI RANK (Destination) -GPWRDMGWTS0527(1001GU1001HB10050405)FROM WESTONARIA EDWARD STREET MAIN TAXI RANK, LOAD, TURN RIGHT FORBES STREET, PROCEED AND TURN LEFT INTO VAN REEBIEK STREET, TURN LEFT INTO NEPTUNUS STREET, TURN RIGHT INTO R28, TURN LEFT INTO N12, PROCEED PASS SIMUNYE EXT 4, TURN LEFT INTO COOK SECTION PRIVATE RD, PROCEED ACROSS RAILWAY LINE, PROCEED AND ENTER COOK 3 MINE TAXI RANK, DROP OFF AND LOAD. RETURN THE SAME ROUTE
- 7.1.1.1 WESTONARIA MAIN TAXI RANK (DAVIES STREET) (Origin), KLOOF MINE TAXI RANK (Destination) -GPWRDMGWTS0510(1000VO1001GX00050404)FROM WESTONARIA DAVIES STREET TAXI RANK, LOAD, TURN 25

LEFT INTO PRESIDENT STYN STREET, TURN RIGHT INTO VAN RIEBEECK STREET, TURN RIGHT INTO JAN BLIGNAUT STREET, THEN TURN RIGHT INTO N12 LEADING TO POTCHEFSTROOM, THEN TURN LEFT INTO A PRIVATE ROAD, DROP OFF AND PICK UP, TURN LEFT INTO BURNSKLOOF DRIVE, DROP OFF NEXT TO TOTAL GARAGE, PROCEED AND TURN LEFT INTO WATERKLOOF STREET, PROCEED PASS FOURWAY STOP, TURN RIGHT INTO BLOMSKLOOF DRIVE, PROCEED AND DROP OFF AND PICK UP AT SPAR, PROCEED AND TURN RIGHT INTO DE VILLIERSKLOOF STREET, DROP OFF, PROCEED AND TURN LEFT INTO PROTEA AVENUE, DROP OFF, TURN BACK AT PINE STREET AND RETURN ALONG PROTEA AVENUE, TURN LEFT INTO GLENHARVIE ROAD, PROCEED PASS KLOOF MINE MAIN OFFICES, PROCEED AND TURN LEFT NEXT TO THE KLOOF OLD POST OFFICES, PROCEED AND TURN RIGHT INTO THE MINE MAIN GATE, PROCEED INTO THE MINE TAXI RANK, DROP OFF AND LOAD.RETURN THE SAME ROUTE

- 7.1.1.1 BEKKERSDAL MAIN TAXI RANK KHOMO-EA-HLABA (Origin), WESTERN AREAS MINE MAIN TAXI RANK (Destination) - GPWRDMGWTS0538(1000VO1001GV00050401)FROM BEKKERSDAL MAIN TAXI RANK, LOAD, TURN LEFT INTO KHOMO-EA-HLABA STREET, TURN LEFT INTO R28, PROCEED PAST SIMUNYE SETTLEMENT, TURN LEFT INTO N12, THEN TURN RIGHT INTO PRIVATE ROAD LEADING TO WESTERN AREAS MINE TAXI RANK, DROP OFF AND LOAD. AND RETURN THE SAME ROUTE
- 7.1.1.1 WESTONARIA MAIN TAXI RANK (DAVIES STREET) (Origin), POORTJIE MAIN TAXI RANK (Destination) -GPWRDMGWTS0515(1000VO1001H000050400)FROM WESTONARIA DAVIES STREET RANK, LOAD, PROCEED INTO PRESIDENT STREET, PROCEED INTO NEPTUNUS STREET, THEN TURN RIGHT INTO R28, PROCEED PASS FOUR WAY STOP, ALONG R28 DROP OFF, PROCEED TO ENGEN GARAGE DROP OFF AND PICK UP, PROCEED TO JACHFONTEIN, DROP OFF AND PICK UP, PROCEED AND TURN LEFT INTO A ROAD LEADING TO POORTJIE MAIN RANK, DROP OFF AND LOAD AND RETURN THE SAME ROUTE
- 7.1.1.1 WESTONARIA MAIN TAXI RANK (DAVIES STREET) (Origin), LEEUDOORN MINE TAXI RANK (Destination) -GPWRDMGWTS0512(1000VO1001GY00050399)FROM WESTONARIA DAVIES STREET MAIN RANK, LOAD, TURN LEFT INTO PRESIDENT STEIN STREET, PROCEED AND TURN RIGHT INTO VAN BIEBEEK STREET, TURN RIGHT INTO JAN BLIGNAUT ROAD, PROCEED AND JOIN N12 LEADING TO POTCEFSTROOM, THEN TURN LEFT INTO A PRIVATE ROAD, DROP OFF AND LOAD, PROCEED PASS GLENHARVIE, THEN TURN RIGHT INTO A PRIVATE ROAD LEADING TO LEEUDORN MINE TAXI RANK, DROP OFF AND LOAD AND RETURN THE SAME ROUTE
- 7.1.1.1 BEKKERSDAL MAIN TAXI RANK KHOMO-EA-HLABA (Origin), RANDFONTEIN STATION MAIN TAXI RANK (Destination) - GPWRDMGWTS0525(1000141001G110050398)FROM KHOMO-EA-HLABA STREET, LOAD, TURN RIGHT INTO R28 TO RANDFONTEIN, PROCEED TO PELZVALLEY ROAD, DROP OFF AND PICK UP ALONG THE ROAD, PROCEED TO SEGAETSHO ROAD, DROP OFF AND PICK UP, PROCEED TO NGQONYELA STREET, DROP OFF AND PICK UP, PROCEED TO FOUR WAY STOP, DROP OFF, PROCEED TO RANDFONTEIN MAIN REEF ROAD, TURN LEFT INTO TWEEDE STREET, AND TURN RIGHT INTO VILLAGE STREET, DROP OFF, PROCEED TO SUTHERLAND STREET, TURN LEFT AND ENTER RANDFONTEIN STATION MAIN TAXI RANK, DROP OFF AND LOAD AND RETURN SAME ROUTE.
- 7.1.1.1 BEKKERSDAL MAIN TAXI RANK KHOMO-EA-HLABA (Origin), JOHANNESBURG WANDERES MAIN RANK (Destination) - GPWRDMGWTS0524(1000141001H600050394)FROM BEKKERSDAL TAXI RANK, LOAD, PROCEED INTO KHOMO-EA-HLABA STREET, PROCEED PASS BEKKERSDAL WEST CLINIC UNTIL STOP SIGN, TURN RIGHT INTO R28. AT THE FOUR-WAY STOP, TURN LEFT INTO N12, PROCEED PASS ZUURBEKOM GARAGE, DROP OFF AND PICK UP, PROCEED TO LENZ N12 ROBOT, DROP OFF ALONG THE ROAD, PROCEED PASS THE SOWETO TURN-OFF, PROCEED ON N12, TURN LEFT INTO M2 EAST AND THEN TURN INTO RISSIK STREET. TURN RIGHT INTO BREE STREET AND THEN TURN LEFT INTO WANDERERS STREET, PROCEED AND ENTER WANDERES TAXI RANK. DROP OFF AND LOAD AND BACK THE SAME ROUTE.
- 7.1.1.1 WESTONARIA MAIN TAXI RANK (FORGES STREET) (Origin), RANDFONTEIN STATION MAIN TAXI RANK (Destination) - GPWRDMGWTS0501(1001GT1001G110050397)FROM WESTONARIA FORBES STREET MAIN TAXI RANK, LOAD, PROCEED INTO FORBES STREET, PROCEED INTO BOTHA STREET, PROCEED TO EDWARD STREET, PROCEED INTO R28, DROP-OFF AND LOAD NEXT TO SEGAETSHO ROAD, PROCEED TO NGQONYELA STREET, DROP -OFF AND PICK UP, PROCEED TO FOUR WAYS STOP, DROP OFF, PROCEED TO RANDFONTEIN MAIN REEF ROAD AND THEN TURN LEFT INTO TWEEDE STREET, TURN RIGHT INTO VILLAGE STREET, DROP OFF, PROCEED TO SUTHERLAND STREET, TURN RIGHT INTO RANDFONTEIN STATION MAIN TAXI RANK, DROP OFF AND LOAD. RETURN THE SAME ROUTE
- 7.1.1.1 BEKKERSDAL MAIN TAXI RANK KHOMO-EA-HLABA (Origin), MACHAENENG TAXI RANK (Destination) -GPWRDMGWTS0547(1000141001H800050395)FROM BEKKERSDAL TAXI RANK, LOAD, TURN LEFT INTO KHOMO-EA-HLABA STREET, PROCEED AND TURN LEFT INTO R28 TO VEREENIGING, PROCEED AND PASS THE JHB-POTCH FOUR-WAY STOP. PROCEED ON R28 AND TURN LEFT INTO GOLDEN HIGHWAY, AND TURN RIGHT

INTO EVATON. COLLECT HAWKERS FROM THE FOLLOWING ADDRESS – 293 AVENDAL RD, 276 BATES ROAD, 293 WEST ROAD, 380 AVONDAL ROAD, 277 AVONDAL RD BACK THE SAME ROUTE

- 7.1.1.1 BEKKERSDAL MAIN TAXI RANK KHOMO-EA-HLABA (Origin), CARLETONVILLE MAIN TAXI RANK (Destination) -GPWRDMGWTS0529(10001410000M10050393)FROM BEKKERSDAL TAXI RANK ON KHOMO-EA-HLABA STREET, LOAD, TURN LEFT INTO R28, PROCEED PAST SIMUNYE SETTLEMENT UNTIL FOURWAY STOP (JOHANNESBURG-POTCHEFSTROOM). TURN RIGHT INTO N12 WEST, PROCEED AND TURN RIGHT INTO R501, PROCEED TO COROBRICK, DROP OFF, PROCEED TO EAST-DRIEFONTEIN ROAD, DROP OFF, PROCEED TO WEST-DRIEFONTEIN ROAD, DROP OFF, PROCEED TO FOURWAY STOP, TURN RIGHT INTO AGNEW ROAD, PROCEED OVER RAILWAY LINE INTO AGATE STREET, PROCEED PASS ANNAN ROAD, THEN TURN INTO ONXY AVENUE, AND THEN TURN LEFT INTO CARLETONVILLE TAXI RANK, DROP OFF AND LOAD AND BACK THE SAME ROUTE
- 7.1.1.2 BEKKERSDAL MAIN TAXI RANK KHOMO-EA-HLABA (Origin), WESTONARIA MAIN TAXI RANK (EDWARD STREET) (Destination) - GPWRDMGWTS0505(1000141001GU00050392)FROM BEKKERSDAL MAIN TAXI RANK, LOAD, TURN RIGHT INTO KHOMO-EA-HLABA STREET, PROCEED AND TURN LEFT INTO R28, PROCEED AND TURN RIGHT INTO VAN DER BEIJL STREET. DROP OFF AND PICK UP, PROCEED TO GRINAKER, DROP OFF AND PICK UP, THEN TURN LEFT TO RAILWAY CROSSING, THEN TURN RIGHT INTO INDUSTRIAL AREA INTO DARFCALL STREET, PROCEED AND TURN LEFT INTO EDWARD AVENUE, PROCEED AND TURN RIGHT INTO THE WESTONARIA EDWARD STREET TAXI RANK, DROP OFF AND LOAD.

RETURN THE SAM EROUTE

ALTERNATIVELY: FROM R28, DROP OFF AT REAKAGA ROAD, PROCEED AND TURN BACK INTO EDWARD STREET, PROCEED ON EDWARD AND DROP OFF ALONG THE ROAD, PROCEED UNTIL YOU EBTER THE WESTONARION EDWARD STREET TAXI RANK

- 7.1.1.2 BEKKERSDAL MAIN TAXI RANK KHOMO-EA-HLABA (Origin), WESTERN AREAS MINE MAIN TAXI RANK (Destination) - GPWRDMGWTS0517(1000141001GV00050391)FROM BEKKERSDAL MAIN RANK KHOMO-EA-HLABA STREET, LOAD, TURN LEFT INTO R28 PROCEED, PROCEED PAST SIMUNYE SETTLEMENT, PROCEED TO FOUR WAY STOP, DROP OFF AND LOAD THEN TURN LEFT INTO N12, THEN TURN RIGHT INTO A PRIVATE ROAD LEADING STRAIGHT TO WESTERN AREAS MINE TAXI RANK, DROP OFF AND LOAD AND RETURN THE SAME ROUTE
- 7.1.1.2 BEKKERSDAL MAIN TAXI RANK KHOMO-EA-HLABA (Origin), COOKE 1, 2,3 & DOORNKOP MINE TAXI RANK (Destination) - GPWRDMGWTS0530(1000141001HA10050389)FROM BEKKERSDAL MAIN RANK, LOAD, TURN LEFT INTO KHOMO-EA-HLABA STREET, TURN LEFT INTO PANYA-PANYA STREET, THEN PROCEED TOWARDS THE NORTH-WEST, EXIT INTO THE ROAD BETWEEN R28 & R559, THEN TURN RIGHT INTO COOKE 2 MINE RANK, DROP OFF AND LOAD, PROCEED TO COOKE 3 MINE RANK, DROP OFF AND LOAD, PROCEED TO COOKE 1 MINE RANK, DROP OFF AND LOAD, RETURN BACK TO R559, PROCEED AND TURN LEFT INTO R558, PROCEED AND RETURN THE SAME ROUTE TO BEKKERSDAL
- 7.1.1.2 BEKKERSDAL MAIN TAXI RANK KHOMO-EA-HLABA (Origin), LENASIA & BARA MAIN TAXI RANK (STATRADE ROUTE MALL) (Destination) - GPWRDMGWTS0521(1000141001H200050390)FROM BEKKERSDAL MAIN RANK, RIGHT INTO KHOMO-EA-HLABA STREET, LOAD, THEN TURN LEFT INTO R28, THEN TURN LEFT INTO N12 LEADING TO JOHANNESBURG, THEN TURN RIGHT INTO R558 LEADING TO LENASIA, THEN TURN LEFT AND PROCEED OVER THE RAILWAY CROSSING, PROCEED TO MAIN RANK TRADE ROUTE MALL, DROP OFF, THEN BACK TO N12 LEADING TO JOHANNESBURG, THEN TURN LEFT INTO OLD POTCHEFSTROOM ROAD, STRAIGHT, PASS PROTEA GARDENS MALL, DROP OFF, PROCEED TO MOROKA POLICE STATION, DROP OFF ALONG THE ROAD, PROCEED TO PIMVILLE, DROP OFF, PROCEED TO BARAGWANATH TAXI RANK, DROP OFF AND LOAD AND RETURN THE SAME ROUTE.
- 7.1.1.2 BEKKERSDAL MAIN TAXI RANK KHOMO-EA-HLABA (Origin), VENTERSPOST AND TOWNSHIP PICK UP POINT NEXT TO POST OFFICE (Destination) - GPWRDMGWTS0532(1000141001H100050387)FROM BEKKERSDAL MAIN RANK, LOAD, TURN LEFT INTO KHOMO-EA-HLABA STREET, PROCEED STRAIGHT AND PASS THE R28, TURN RIGHT INTO A ROAD LEADING TO VENTERSPOST, PROCEED AND DROP OFF AT STOP SIGN, TURN RIGHT INTO VENTERSPOST PRIVATE ROAD, PROCEED AND ENTER VENTERSPOST TOWNSHIP TEMPORARY TAXI RANK NEXT TO POST OFFICE, DROP OFF AND LOAD. RETURN BACK THE SAME ROUTE
- 7.1.1.2 BEKKERSDAL MAIN TAXI RANK KHOMO-EA-HLABA (Origin), LERATON HOSPITAL TAXI RANK (Destination) -GPWRDMGWTS0531(1000141001H910050388)FROM BEKKERSDAL MAIN RANK, LOAD, TURN LEFT INTO

KHOMO-EA-HLABA STREET, TURN LEFT INTO PANYA-PANYA STREET, PROCEED TO THE NORTH WEST EXIT, TURN RIGHT INTO THE ROAD BETWEEN R28 & R558, THEN STRAIGHT AND TURN LEFT INTO R559. THEN STRAIGHT AND PASS A FOURWAY STOP, AND LEFT INTO LERATONG HOSPITAL MAIN TAXI RANK, DROP OFF AND LOAD. AND RETURN SAME ROUTE

7.1.1.2 BEKKERSDAL MAIN TAXI RANK KHOMO-EA-HLABA (Origin), ELISBURG MINE TAXI RANK (Destination) -GPWRDMGWTS0537(1000141001GW00050386)FROM BEKKERSDAL MAIN RANK, LOAD, TURN LEFT INTO KHOMO-EA-HLABA STREET, PROCEED AND TURN LEFT INTO R28,TURN RIGHT INTO N12, PROCEED STRAIGHT UNTIL TURNING RIGHT INTO ROAD PASSING HILLSHAVEN, TURN LEFT INTO ROAD LEADING TO ELISBURG MINE TAXI RANK, DROP OFF AND LOAD AND RETURN BACK TO BEKKERSDAL PASS WESTONARIA

- 7.1.1.2 BEKKERSDAL MAIN TAXI RANK KHOMO-EA-HLABA (Origin), CARLETONVILLE MAIN TAXI RANK (Destination) -GPWRDMGWTS0535(10001410000M10050385)FROM BEKKERSDAL MAIN RANK, LOAD, TURN LEFT INTO KHOMO-EA-HLABA STREET, PROCEED AND TURN LEFT INTO R28, PROCEED TILL FOUR-WAY STOP (JHB-POTCH), TURN RIGHT INTO N12 WEST, PROCEED AND TURN RIGHT INTO R501, PROCEED UNTIL FOUR-WAY STOP, TURN RIGHT INTO ADNEW STREET, PROCEED OVER RAILWAY LINE INTO AGATE STREET, PROCEED ACROSS ANNAN ROAD, PROCEED INTO ONXY AVENUE, THEN TURN LEFT INTO CARLETONVILLE TAXI RANK, DROP OFF AND LOAD AND BACK THE SAME ROUTE
- 7.1.1.2 BEKKERSDAL MAIN TAXI RANK KHOMO-EA-HLABA (Origin), KLOOF MINE TAXI RANK (Destination) -GWRDMGWTS0536(1000141001GX00050384)FROM BEKKERSDAL MAIN RANK, LOAD, TURN LEFT INTO KHOMO-EA-HLABA STREET, PROCEED AND TURN LEFT INTO R28, TURN RIGHT INTO N12, THEN TURN LEFT INTO ROAD PASSING GLENHARVIE, THEN TURN LEFT INTO PRIVATE ROAD LEADING STRAIGHT TO KLOOF MINE TAXI RANK, DROP OFF AND LOAD AND RETURN BACK SAME ROUTE
- 7.1.1.2 BEKKERSDAL MAIN TAXI RANK KHOMO-EA-HLABA (Origin), LIBANON MINE TAXI RANK (Destination) -GPWRDMGWTS0534(1000141001GZ00050383)FROM BEKEKRSDAL MAIN RANK, LOAD, TURN LEFT INTO KHOMO-EA-HLABA STREET, PROCEED AND TURN LEFT INTO R28, TURN RIGHT INTO VANDERBIJL STREET, TURN LEFT AND PROCEED OVER RAILWAY LINE, TURN RIGHT INTO BRIDGES STREET, THEN PROCEED STRAIGHT TO LIBANON MINE TAXI RANK, DROP OFF AND LOAD RETURN USING SAME ROUTE BACK TO BEKKERSDAL
- 7.1.1.3 WESTONARIA MAIN TAXI RANK (DAVIES STREET) (Origin), WESTERN AREAS MINE MAIN TAXI RANK (Destination) - GPWRDMGWTS0508(1000141001GV00050381)FROM WESTONARIA DAVIES STREET RANK, LOAD, PROCEED INTO PRESIDENT STREET, PROCEED INTO VAN RIEBECK STREET, PROCEED INTO NEPTUNUS STREET, THEN TURN RIGHT INTO R28, PROCEED AND TURN LEFT INTO N12, THEN TURN RIGHT INTO A PRIVATE ROAD LEADING STRAIGHT TO WESTERN AREAS MINE TAXI RANK, DROP OFF AND LOAD AND RETURN THE SAME ROUTE.
- 7.1.1.3 BEKKERSDAL MAIN TAXI RANK KHOMO-EA-HLABA (Origin), LEEUDOORN MINE TAXI RANK (Destination) -GPWRDMGWTS0533(1000141001GY00050382)FROM BEKKERSDAL MAIN RANK, LOAD, TURN LEFT INTO KHOMO-EA-HLABA STREET, PROCEED AND TURN LEFT INTO R28, THEN TURN RIGHT INTO N12, TURN LEFT INTO PRIVATE ROAD PASSING GLENHARVIE, THEN TURN RIGHT INTO LEEUDORN MINE TAXI RANK, DROP OFF AND LOAD. AND RETURN SAME ROUTE
- 7.1.1.3 BEKKERSDAL MAIN TAXI RANK KHOMO-EA-HLABA (Origin), LIBANON MINE TAXI RANK (Destination) -GPWRDMGWTS0513(1001H51001GZ00050376)FROM BEKEKRSDAL MAIN RANK, LOAD, TURN LEFT INTO KHOMO-EA-HLABA STREET, PROCEED TO R28 ROAD,TURN LEFT INTO R28, TURN RIGHT INTO VANDERBIJL STREET, TURN LEFT AND PROCEED OVER THE RAIL-WAY CROSSING,THEN TURN RIGHT AND LEFT THEN PROCEED STRAIGHT AND TURN RIGHT INTO BRIDGES STREET, PROCEED STRAIGHT TO LIBANON MINE TAXI RANK, DROP OFF AND LOAD RETURN USING SAME ROUTE BACK TO BEKKERSDAL
- 7.1.1.3 BEKKERSDAL MAIN TAXI RANK KHOMO-EA-HLABA (Origin), ELISBURG MINE TAXI RANK (Destination) -GPWRDMGWTS0518(1000141001GW00050379)FROM BEKKERSDAL MAIN RANK INTO KHOMO-EA-HLABA STREET, LOAD; PROCEED TO R28 ROAD, TURN LEFT INTO R28, THEN PROCEED STRAIGHT AND CROSS THE FOUR WAY STOP, DROP OFF AND PICK UP, THEN TURN RIGHT INTO A ROAD WHICH PASSES HILLSHAVEN, THEN TURN LEFT INTO A ROAD LEADING TOWARD THE MINE AND TURN LEFT INTO A PRIVATE MINE ROAD LEADING TO ELISBURG MINE RANK AND RETURN THE SAME ROUTE

7.1.1.3 BEKKERSDAL MAIN TAXI RANK KHOMO-EA-HLABA (Origin), POORTJIE MAIN TAXI RANK (Destination) -GPWRDMGWTS0516(1000141001H000050380)FROM BEKKERSDAL MAIN RANK KHOMO-EA-HLABA STREET, LOAD, TURN LEFT INTO R28, PROCEED PAST SIMUNYE SETTLEMENT, PROCEED PASS FOUR WAY STOP, PROCEED ALONG R28 TO ENGEN GARAGE, DROP OFF AND PICK UP, THEN PROCEED STRAIGHT ALONG A ROAD LEADING TO VEREENIGING THEN TURN LEFT INTO A ROAD LEADING TO POORTJIE TAXI RANK, DROP OFF AND LOAD AND RETURN THE SAME ROUTE.

3) 3499 MEHLOMAKHULU STREET, BEKKERSDAL, WESTONARIA, 1779 GREATER WESTONARIA

TRANSPORT SERVICES

Gazette Number: WR30 (18 Apr 2012)

5) 1 x 11 (Seating)

- 1) AOGPGP0110020 2) BS MBUZWENI 6907285335089 2
- 4) not available New OL
- 6)
- 7.1.) Proposed List of Routes
- 7.1.1.) Minibus taxi-type service
- 7.1.1.1. BEKKERSDAL MAIN TAXI RANK KHOMO-EA-HLABA (Origin), POORTJIE MAIN TAXI RANK (Destination) -GPWRDMGWTS0516(1000141001H000050380)FROM BEKKERSDAL MAIN RANK KHOMO-EA-HLABA STREET, LOAD, TURN LEFT INTO R28, PROCEED PAST SIMUNYE SETTLEMENT, PROCEED PASS FOUR WAY STOP, PROCEED ALONG R28 TO ENGEN GARAGE, DROP OFF AND PICK UP, THEN PROCEED STRAIGHT ALONG A ROAD LEADING TO VEREENIGING THEN TURN LEFT INTO A ROAD LEADING TO POORTJIE TAXI RANK, DROP OFF AND LOAD AND RETURN THE SAME ROUTE.
- 7.1.1.2. WESTONARIA MAIN TAXI RANK (DAVIES STREET) (Origin), WESTERN AREAS MINE MAIN TAXI RANK (Destination) - GPWRDMGWTS0508(1000141001GV00050381)FROM WESTONARIA DAVIES STREET RANK, LOAD, PROCEED INTO PRESIDENT STREET, PROCEED INTO VAN RIEBECK STREET, PROCEED INTO NEPTUNUS STREET, THEN TURN RIGHT INTO R28, PROCEED AND TURN LEFT INTO N12, THEN TURN RIGHT INTO A PRIVATE ROAD LEADING STRAIGHT TO WESTERN AREAS MINE TAXI RANK, DROP OFF AND LOAD AND RETURN THE SAME ROUTE.
- 7.1.1.3. BEKKERSDAL MAIN TAXI RANK KHOMO-EA-HLABA (Origin), LEEUDOORN MINE TAXI RANK (Destination) -GPWRDMGWTS0533(1000141001GY00050382)FROM BEKKERSDAL MAIN RANK, LOAD, TURN LEFT INTO KHOMO-EA-HLABA STREET, PROCEED AND TURN LEFT INTO R28, THEN TURN RIGHT INTO N12, TURN LEFT INTO PRIVATE ROAD PASSING GLENHARVIE, THEN TURN RIGHT INTO LEEUDORN MINE TAXI RANK, DROP OFF AND LOAD. AND RETURN SAME ROUTE
- 7.1.1.4. BEKKERSDAL MAIN TAXI RANK KHOMO-EA-HLABA (Origin), LIBANON MINE TAXI RANK (Destination) -GPWRDMGWTS0534(1000141001GZ00050383)FROM BEKEKRSDAL MAIN RANK, LOAD, TURN LEFT INTO KHOMO-EA-HLABA STREET, PROCEED AND TURN LEFT INTO R28, TURN RIGHT INTO VANDERBIJL STREET, TURN LEFT AND PROCEED OVER RAILWAY LINE, TURN RIGHT INTO BRIDGES STREET, THEN PROCEED STRAIGHT TO LIBANON MINE TAXI RANK, DROP OFF AND LOAD RETURN USING SAME ROUTE BACK TO BEKKERSDAL
- 7.1.1.5. BEKKERSDAL MAIN TAXI RANK KHOMO-EA-HLABA (Origin), KLOOF MINE TAXI RANK (Destination) -GWRDMGWTS0536(1000141001GX00050384)FROM BEKKERSDAL MAIN RANK, LOAD, TURN LEFT INTO KHOMO-EA-HLABA STREET, PROCEED AND TURN LEFT INTO R28, TURN RIGHT INTO N12, THEN TURN LEFT INTO ROAD PASSING GLENHARVIE, THEN TURN LEFT INTO PRIVATE ROAD LEADING STRAIGHT TO KLOOF MINE TAXI RANK, DROP OFF AND LOAD AND RETURN BACK SAME ROUTE
- 7.1.1.6. BEKKERSDAL MAIN TAXI RANK KHOMO-EA-HLABA (Origin), CARLETONVILLE MAIN TAXI RANK (Destination) -GPWRDMGWTS0535(10001410000M10050385)FROM BEKKERSDAL MAIN RANK, LOAD, TURN LEFT INTO KHOMO-EA-HLABA STREET, PROCEED AND TURN LEFT INTO R28, PROCEED TILL FOUR-WAY STOP (JHB-POTCH), TURN RIGHT INTO N12 WEST, PROCEED AND TURN RIGHT INTO R501, PROCEED UNTIL FOUR-WAY STOP, TURN RIGHT INTO ADNEW STREET, PROCEED OVER RAILWAY LINE INTO AGATE STREET, PROCEED ACROSS ANNAN ROAD, PROCEED INTO ONXY AVENUE, THEN TURN LEFT INTO CARLETONVILLE TAXI RANK, DROP OFF AND LOAD AND BACK THE SAME ROUTE
- 7.1.1.7. BEKKERSDAL MAIN TAXI RANK KHOMO-EA-HLABA (Origin), ELISBURG MINE TAXI RANK (Destination) -GPWRDMGWTS0537(1000141001GW00050386)FROM BEKKERSDAL MAIN RANK, LOAD, TURN LEFT INTO KHOMO-EA-HLABA STREET, PROCEED AND TURN LEFT INTO R28,TURN RIGHT INTO N12, PROCEED STRAIGHT UNTIL TURNING RIGHT INTO ROAD PASSING HILLSHAVEN, TURN LEFT INTO ROAD LEADING TO ELISBURG MINE TAXI RANK, DROP OFF AND LOAD AND RETURN BACK TO BEKKERSDAL PASS WESTONARIA
- 7.1.1.8. BEKKERSDAL MAIN TAXI RANK KHOMO-EA-HLABA (Origin), VENTERSPOST AND TOWNSHIP PICK UP POINT NEXT TO POST OFFICE (Destination) - GPWRDMGWTS0532(1000141001H100050387)FROM BEKKERSDAL MAIN RANK, LOAD, TURN LEFT INTO KHOMO-EA-HLABA STREET, PROCEED STRAIGHT AND PASS THE R28, TURN RIGHT INTO A ROAD LEADING TO VENTERSPOST, PROCEED AND DROP OFF AT STOP SIGN, TURN RIGHT INTO VENTERSPOST PRIVATE ROAD, PROCEED AND ENTER VENTERSPOST TOWNSHIP TEMPORARY TAXI RANK NEXT TO POST OFFICE, DROP OFF AND LOAD. RETURN BACK THE SAME ROUTE

- 7.1.1.9. BEKKERSDAL MAIN TAXI RANK KHOMO-EA-HLABA (Origin), LERATON HOSPITAL TAXI RANK (Destination) -GPWRDMGWTS0531(1000141001H910050388)FROM BEKKERSDAL MAIN RANK, LOAD, TURN LEFT INTO KHOMO-EA-HLABA STREET, TURN LEFT INTO PANYA-PANYA STREET, PROCEED TO THE NORTH WEST EXIT, TURN RIGHT INTO THE ROAD BETWEEN R28 & R558, THEN STRAIGHT AND TURN LEFT INTO R559. THEN STRAIGHT AND PASS A FOURWAY STOP, AND LEFT INTO LERATONG HOSPITAL MAIN TAXI RANK, DROP OFF AND LOAD. AND RETURN SAME ROUTE
- 7.1.1.1 BEKKERSDAL MAIN TAXI RANK KHOMO-EA-HLABA (Origin), COOKE 1, 2,3 & DOORNKOP MINE TAXI RANK (Destination) - GPWRDMGWTS0530(1000141001HA10050389)FROM BEKKERSDAL MAIN RANK, LOAD, TURN LEFT INTO KHOMO-EA-HLABA STREET, TURN LEFT INTO PANYA-PANYA STREET, THEN PROCEED TOWARDS THE NORTH-WEST, EXIT INTO THE ROAD BETWEEN R28 & R559, THEN TURN RIGHT INTO COOKE 2 MINE RANK, DROP OFF AND LOAD, PROCEED TO COOKE 3 MINE RANK, DROP OFF AND LOAD,PROCEED TO COOKE 1 MINE RANK, DROP OFF AND LOAD,RETURN BACK TO R559, PROCEED AND TURN LEFT INTO R558, PROCEED AND RETURN THE SAME ROUTE TO BEKKERSDAL
- 7.1.1.1 BEKKERSDAL MAIN TAXI RANK KHOMO-EA-HLABA (Origin), LENASIA & BARA MAIN TAXI RANK (STATRADE ROUTE MALL) (Destination) - GPWRDMGWTS0521(1000141001H200050390)FROM BEKKERSDAL MAIN RANK, RIGHT INTO KHOMO-EA-HLABA STREET, LOAD, THEN TURN LEFT INTO R28, THEN TURN LEFT INTO N12 LEADING TO JOHANNESBURG, THEN TURN RIGHT INTO R558 LEADING TO LENASIA, THEN TURN LEFT AND PROCEED OVER THE RAILWAY CROSSING, PROCEED TO MAIN RANK TRADE ROUTE MALL, DROP OFF, THEN BACK TO N12 LEADING TO JOHANNESBURG, THEN TURN LEFT INTO OLD POTCHEFSTROOM ROAD, STRAIGHT, PASS PROTEA GARDENS MALL, DROP OFF, PROCEED TO MOROKA POLICE STATION, DROP OFF ALONG THE ROAD, PROCEED TO PIMVILLE, DROP OFF, PROCEED TO BARAGWANATH TAXI RANK, DROP OFF AND LOAD AND RETURN THE SAME ROUTE.
- 7.1.1.1 BEKKERSDAL MAIN TAXI RANK KHOMO-EA-HLABA (Origin), WESTERN AREAS MINE MAIN TAXI RANK (Destination) - GPWRDMGWTS0517(1000141001GV00050391)FROM BEKKERSDAL MAIN RANK KHOMO-EA-HLABA STREET, LOAD, TURN LEFT INTO R28 PROCEED, PROCEED PAST SIMUNYE SETTLEMENT, PROCEED TO FOUR WAY STOP, DROP OFF AND LOAD THEN TURN LEFT INTO N12, THEN TURN RIGHT INTO A PRIVATE ROAD LEADING STRAIGHT TO WESTERN AREAS MINE TAXI RANK, DROP OFF AND LOAD AND RETURN THE SAME ROUTE
- 7.1.1.1 BEKKERSDAL MAIN TAXI RANK KHOMO-EA-HLABA (Origin), WESTONARIA MAIN TAXI RANK (EDWARD STREET) (Destination) - GPWRDMGWTS0505(1000141001GU00050392)FROM BEKKERSDAL MAIN TAXI RANK, LOAD, TURN RIGHT INTO KHOMO-EA-HLABA STREET, PROCEED AND TURN LEFT INTO R28, PROCEED AND TURN RIGHT INTO VAN DER BEIJL STREET. DROP OFF AND PICK UP, PROCEED TO GRINAKER, DROP OFF AND PICK UP, THEN TURN LEFT TO RAILWAY CROSSING, THEN TURN RIGHT INTO INDUSTRIAL AREA INTO DARFCALL STREET, PROCEED AND TURN LEFT INTO EDWARD AVENUE, PROCEED AND TURN RIGHT INTO THE WESTONARIA EDWARD STREET TAXI RANK. DROP OFF AND LOAD.

RETURN THE SAM EROUTE

ALTERNATIVELY: FROM R28, DROP OFF AT REAKAGA ROAD, PROCEED AND TURN BACK INTO EDWARD STREET, PROCEED ON EDWARD AND DROP OFF ALONG THE ROAD, PROCEED UNTIL YOU EBTER THE WESTONARION EDWARD STREET TAXI RANK

- 7.1.1.1 BEKKERSDAL MAIN TAXI RANK KHOMO-EA-HLABA (Origin), CARLETONVILLE MAIN TAXI RANK (Destination) -GPWRDMGWTS0529(10001410000M10050393)FROM BEKKERSDAL TAXI RANK ON KHOMO-EA-HLABA STREET, LOAD, TURN LEFT INTO R28, PROCEED PAST SIMUNYE SETTLEMENT UNTIL FOURWAY STOP (JOHANNESBURG-POTCHEFSTROOM). TURN RIGHT INTO N12 WEST, PROCEED AND TURN RIGHT INTO R501, PROCEED TO COROBRICK, DROP OFF, PROCEED TO EAST-DRIEFONTEIN ROAD, DROP OFF, PROCEED TO WEST-DRIEFONTEIN ROAD, DROP OFF, PROCEED TO FOURWAY STOP, TURN RIGHT INTO AGNEW ROAD, PROCEED OVER RAILWAY LINE INTO AGATE STREET, PROCEED PASS ANNAN ROAD, THEN TURN INTO ONXY AVENUE, AND THEN TURN LEFT INTO CARLETONVILLE TAXI RANK, DROP OFF AND LOAD AND BACK THE SAME ROUTE
- 7.1.1.1 BEKKERSDAL MAIN TAXI RANK KHOMO-EA-HLABA (Origin), JOHANNESBURG WANDERES MAIN RANK (Destination) - GPWRDMGWTS0524(1000141001H600050394)FROM BEKKERSDAL TAXI RANK, LOAD, PROCEED INTO KHOMO-EA-HLABA STREET, PROCEED PASS BEKKERSDAL WEST CLINIC UNTIL STOP SIGN, TURN RIGHT

INTO R28. AT THE FOUR-WAY STOP, TURN LEFT INTO N12, PROCEED PASS ZUURBEKOM GARAGE, DROP OFF AND PICK UP, PROCEED TO LENZ N12 ROBOT, DROP OFF ALONG THE ROAD, PROCEED PASS THE SOWETO TURN-OFF, PROCEED ON N12, TURN LEFT INTO M2 EAST AND THEN TURN INTO RISSIK STREET. TURN RIGHT INTO BREE STREET AND THEN TURN LEFT INTO WANDERERS STREET, PROCEED AND ENTER WANDERES TAXI RANK. DROP OFF AND LOAD AND BACK THE SAME ROUTE.

- 7.1.1.1 BEKKERSDAL MAIN TAXI RANK KHOMO-EA-HLABA (Origin), MACHAENENG TAXI RANK (Destination) -GPWRDMGWTS0547(1000141001H800050395)FROM BEKKERSDAL TAXI RANK, LOAD, TURN LEFT INTO KHOMO-EA-HLABA STREET, PROCEED AND TURN LEFT INTO R28 TO VEREENIGING, PROCEED AND PASS THE JHB-POTCH FOUR-WAY STOP. PROCEED ON R28 AND TURN LEFT INTO GOLDEN HIGHWAY, AND TURN RIGHT INTO EVATON. COLLECT HAWKERS FROM THE FOLLOWING ADDRESS – 293 AVENDAL RD, 276 BATES ROAD, 293 WEST ROAD, 380 AVONDAL ROAD, 277 AVONDAL RD BACK THE SAME ROUTE
- 7.1.1.1 WESTONARIA MAIN TAXI RANK (FORGES STREET) (Origin), RANDFONTEIN STATION MAIN TAXI RANK (Destination) - GPWRDMGWTS0501(1001GT1001G110050397)FROM WESTONARIA FORBES STREET MAIN TAXI RANK, LOAD, PROCEED INTO FORBES STREET, PROCEED INTO BOTHA STREET, PROCEED TO EDWARD STREET, PROCEED INTO R28, DROP-OFF AND LOAD NEXT TO SEGAETSHO ROAD, PROCEED TO NGQONYELA STREET, DROP -OFF AND PICK UP, PROCEED TO FOUR WAYS STOP, DROP OFF, PROCEED TO RANDFONTEIN MAIN REEF ROAD AND THEN TURN LEFT INTO TWEEDE STREET, TURN RIGHT INTO VILLAGE STREET, DROP OFF, PROCEED TO SUTHERLAND STREET, TURN RIGHT INTO RANDFONTEIN STATION MAIN TAXI RANK, DROP OFF AND LOAD. RETURN THE SAME ROUTE
- 7.1.1.1 BEKKERSDAL MAIN TAXI RANK KHOMO-EA-HLABA (Origin), RANDFONTEIN STATION MAIN TAXI RANK (Destination) - GPWRDMGWTS0525(1000141001G110050398)FROM KHOMO-EA-HLABA STREET, LOAD, TURN RIGHT INTO R28 TO RANDFONTEIN, PROCEED TO PELZVALLEY ROAD, DROP OFF AND PICK UP ALONG THE ROAD, PROCEED TO SEGAETSHO ROAD, DROP OFF AND PICK UP, PROCEED TO NGQONYELA STREET, DROP OFF AND PICK UP, PROCEED TO FOUR WAY STOP, DROP OFF, PROCEED TO RANDFONTEIN MAIN REEF ROAD, TURN LEFT INTO TWEEDE STREET, AND TURN RIGHT INTO VILLAGE STREET, DROP OFF, PROCEED TO SUTHERLAND STREET, TURN LEFT AND ENTER RANDFONTEIN STATION MAIN TAXI RANK, DROP OFF AND LOAD AND RETURN SAME ROUTE.
- 7.1.1.1 WESTONARIA MAIN TAXI RANK (DAVIES STREET) (Origin), LEEUDOORN MINE TAXI RANK (Destination) -GPWRDMGWTS0512(1000VO1001GY00050399)FROM WESTONARIA DAVIES STREET MAIN RANK, LOAD, TURN LEFT INTO PRESIDENT STEIN STREET, PROCEED AND TURN RIGHT INTO VAN BIEBEEK STREET, TURN RIGHT INTO JAN BLIGNAUT ROAD, PROCEED AND JOIN N12 LEADING TO POTCEFSTROOM, THEN TURN LEFT INTO A PRIVATE ROAD, DROP OFF AND LOAD, PROCEED PASS GLENHARVIE, THEN TURN RIGHT INTO A PRIVATE ROAD LEADING TO LEEUDORN MINE TAXI RANK, DROP OFF AND LOAD AND RETURN THE SAME ROUTE
- 7.1.1.2 WESTONARIA MAIN TAXI RANK (DAVIES STREET) (Origin), POORTJIE MAIN TAXI RANK (Destination) -GPWRDMGWTS0515(1000VO1001H000050400)FROM WESTONARIA DAVIES STREET RANK, LOAD, PROCEED INTO PRESIDENT STREET, PROCEED INTO NEPTUNUS STREET, THEN TURN RIGHT INTO R28, PROCEED PASS FOUR WAY STOP, ALONG R28 DROP OFF, PROCEED TO ENGEN GARAGE DROP OFF AND PICK UP, PROCEED TO JACHFONTEIN, DROP OFF AND PICK UP, PROCEED AND TURN LEFT INTO A ROAD LEADING TO POORTJIE MAIN RANK, DROP OFF AND LOAD AND RETURN THE SAME ROUTE
- 7.1.1.2 BEKKERSDAL MAIN TAXI RANK KHOMO-EA-HLABA (Origin), WESTERN AREAS MINE MAIN TAXI RANK (Destination) - GPWRDMGWTS0538(1000VO1001GV00050401)FROM BEKKERSDAL MAIN TAXI RANK, LOAD, TURN LEFT INTO KHOMO-EA-HLABA STREET, TURN LEFT INTO R28, PROCEED PAST SIMUNYE SETTLEMENT, TURN LEFT INTO N12, THEN TURN RIGHT INTO PRIVATE ROAD LEADING TO WESTERN AREAS MINE TAXI RANK, DROP OFF AND LOAD. AND RETURN THE SAME ROUTE
- 7.1.1.2 WESTONARIA MAIN TAXI RANK (DAVIES STREET) (Origin), ELISBURG MINE TAXI RANK (Destination) -GPWRDMGWTS0509(1000VO1001GW00050402)FROM WESTONARIA DAVIES STREET RANK, LOAD, PROCEED INTO PRESIDENT STREET, PROCEED INTO VAN RIEBEECK STREET, PROCEED INTO NEPTUNUS STREET, THEN TURN RIGHT INTO R28, PROCEED PASS FOUR WAY STOP, DROP OFF AND PICK UP ALONG R28, PROCEED INTO R28 ROAD LEADING TO VEREENIGING, THEN TURN RIGHT INTO A PRIVATE ROAD PASSING HILLSHAVEN, DROP OFF AND PICK UP, THEN PROCEED INTO D1520 ROAD, TURN LEFT INTO A PRIVATE ROAD LEADING TO ELISBURG MINE TAXI RANK. DROP OFF AND LOAD AND RETURN THE SAME ROUTE.
- 7.1.1.2 WESTONARIA MAIN TAXI RANK (DAVIES STREET) (Origin), LENASIA & BARA STATION MAIN TAXI RANK (TRADE ROUTE MALL) (Destination) GPWRDMGWTS0522(1000VO1001H300050403)FROM WESTONARIA DAVIES

STREET RANK, LOAD, PROCEED INTO PRESIDENT STREET, PROCEED INTO VAN RIEBEECK STREET, PROCEED INTO NEPUTUNUS STREET, TURN RIGHT INTO R28, THEN LEFT INTO N12, PROCEED TO ZUURBEKOM GARAGE, DROP OFF AND LOAD, PROCEED INTO R558, LEADING TO LENASIA, PROCEED OVER THE RAILWAY CROSSING, PROCEED TO TRADE ROUTE MALL MAIN RANK, DROP OFF BACK, RETURN BACK TO N12 LEADING TO JOHANNESBURG, THEN TURN LEFT INTO OLD POTCHEFSTROOM ROAD, PROCEED TO PROTEA GARDEN MALL, DROP OFF, PROCEED TO MOROKA POLICE STATION, DROP OFF ALONG THE ROAD, PROCEED TO BARAGWANATH TAXI RANK, DROP OFF AND LOAD.

AND RETURN THE SAME ROUTE

- 7.1.1.2 WESTONARIA MAIN TAXI RANK (DAVIES STREET) (Origin), KLOOF MINE TAXI RANK (Destination) -GPWRDMGWTS0510(1000VO1001GX00050404)FROM WESTONARIA DAVIES STREET TAXI RANK, LOAD, TURN LEFT INTO PRESIDENT STYN STREET, TURN RIGHT INTO VAN RIEBEECK STREET, TURN RIGHT INTO JAN BLIGNAUT STREET, THEN TURN RIGHT INTO N12 LEADING TO POTCHEFSTROOM, THEN TURN LEFT INTO A PRIVATE ROAD, DROP OFF AND PICK UP, TURN LEFT INTO BURNSKLOOF DRIVE, DROP OFF NEXT TO TOTAL GARAGE, PROCEED AND TURN LEFT INTO WATERKLOOF STREET, PROCEED PASS FOURWAY STOP, TURN RIGHT INTO BLOMSKLOOF DRIVE, PROCEED AND DROP OFF AND PICK UP AT SPAR, PROCEED AND TURN RIGHT INTO BLOMSKLOOF STREET, DROP OFF, PROCEED AND TURN LEFT INTO PROTEA AVENUE, DROP OFF, TURN BACK AT PINE STREET AND RETURN ALONG PROTEA AVENUE, TURN LEFT INTO GLENHARVIE ROAD, PROCEED PASS KLOOF MINE MAIN OFFICES, PROCEED AND TURN LEFT NEXT TO THE KLOOF OLD POST OFFICES, PROCEED AND TURN RIGHT INTO THE MINE MAIN GATE, PROCEED INTO THE MINE TAXI RANK, DROP OFF AND LOAD.RETURN THE SAME ROUTE
- 7.1.1.2 WESTONARIA MAIN TAXI RANK (EDWARD STREET) (Origin), COOKE 3 MINE TAXI RANK (Destination) -GPWRDMGWTS0527(1001GU1001HB10050405)FROM WESTONARIA EDWARD STREET MAIN TAXI RANK, LOAD, TURN RIGHT FORBES STREET, PROCEED AND TURN LEFT INTO VAN REEBIEK STREET, TURN LEFT INTO NEPTUNUS STREET, TURN RIGHT INTO R28, TURN LEFT INTO N12, PROCEED PASS SIMUNYE EXT 4, TURN LEFT INTO COOK SECTION PRIVATE RD, PROCEED ACROSS RAILWAY LINE, PROCEED AND ENTER COOK 3 MINE TAXI RANK, DROP OFF AND LOAD. RETURN THE SAME ROUTE
- 7.1.1.2 WESTONARIA MAIN TAXI RANK (DAVIES STREET) (Origin), VENTERSPOST AND TOWNSHIP PICK UP POINT NEXT TO POST OFFICE (Destination) - GPWRDMGWTS0520(1001GU1001H100050406)FROM WESTONARIA FORBES RANK, LOAD, TURN LEFT INTO FORBES STREET, THEN LEFT INTO CONDRINGTON STREET, THEN RIGHT OVER THE RAILWAY CROSSING, PROCEED AND TURN LEFT INTO VANDERBIJL STREET, PROCEED STRAIGHT TO VENTERPOST MINE, DROP OFF AND LOAD, THEN PROCEED TO VENTERPOST TOWNSHIP, DROP OFF AND LOAD. AND RETURN THE SAME ROUTE.
- 7.1.1.2 WESTONARIA MAIN TAXI RANK (DAVIES STREET) (Origin), RANDFONTEIN STATION MAIN TAXI RANK (Destination) - GPWRDMGWTS0526(1001GT1001G110050407)FROM FORBES STREET TAXI RANK, LOAD, PROCEED INTO FORBES STREET, PROCEED INTO BOTHA STREET, PROCEED UP TO EDWARDS STREET, TURN RIGHT INTO R28, PROCEED TO PEZVALLEY ROAD, DROP OFF, PROCEED TO SEGAETSHO ROAD DROP OFF, PROCEED TO NGQONYELA STREET, DROP OFF, PROCEED TO FOUR-WAY STOP, DROP OFF, PROCEED TO MAIN REEF ROAD IN RANDFONTEIN, TURN LEFT INTO TWEEDE STREET, TURN RIGHT INTO VILLAGE STREET, DROP OFF, PROCEED TO SUTHERLAND STREET, TURN LEFT INTO RANDFONTEIN STATION TAXI RANK, DROP OFF AND LOAD AND RETURN THE SAME ROUTE.
- 7.1.1.2 BEKKERSDAL MAIN TAXI RANK KHOMO-EA-HLABA (Origin), LEEUDOORN MINE TAXI RANK (Destination) -GPWRDMGWTS0511(1001H51001GY00051613)FROM BEKKERSDAL MAIN TAXI RANK, LOAD, TURN RIGHT INTO KHOMO-EA-HLABA STREET, PROCEED TO R28 ROAD, TURN LEFT INTO R28, THEN TURN RIGHT INTO N12, LEADING TO POTCHEFSTROOM, THEN TURN LEFT INTO A PRIVATE ROAD, DROP OFF AND LOAD, PROCEED PASS GLENHARVIE, THEN TURN RIGHT INTO A PRIVATE ROAD LEADING TO LEEUDORN MINE TAXI RANK DROP OFF AND LOAD AND RETURN THE SAME ROUTE.
- 7.1.1.2 WESTONARIA MAIN TAXI RANK (DAVIES STREET) (Origin), LIBANON MINE TAXI RANK (Destination) -GPWRDMGWTS0514(1000VO1001GZ00051614)FROM WESTONARIA DAVIES STREET TAXI RANK, LOAD, TURN LEFT INTO PRESIDENT STYN STREET, TURN RIGHT INTO BOTHA STREET WHICH JOINS BRIDGES STREET, THEN PROCEED STRAIGHT TO LIBANON MINE TAXI RANK. DROP OFF AND LOAD. AND RETURN THE SAME ROUTE
- 7.1.1.3 WESTONARIA MAIN TAXI RANK (DAVIES STREET) (Origin), CARLETONVILLE MAIN TAXI RANK (Destination) -GPWRDMGWTS0528(1000VO10000M10051617)FROM DAVIES STREET TAXI RANK, LOAD, PROCEED INTO ALLEN STREET, TURN RIGHT INTO BOTHA STREET, TURN LEFT INTO LIBANON GOLD MINE PRIVATE ROAD, THEN TURN RIGHT INTO N12 (JOHANNESBURG-POTCHEFSTROOM ROAD), THEN TURN RIGHT INTO R501, PROCEED PASS COROBRICK, DROP OFF, PROCEED TO EAST-DRIEFONTEIN ROAD, DROP OFF, PROCEED TO

WEST-DRIEFONTEIN ROAD, DROP OFF, PROCEED TO FOUR WAY STOP, TURN INTO AGNEW STREET, PROCEED OVER RAILWAY LINE INTO AGATE STREET, PROCEED PASS ANNAN ROAD, THEN TURN INTO ONYX AVENUE, THEN TURN LEFT INTO CARLETONVILLE TAXI RANK, DROP OFF AND LOAD. AND BACK SAME ROUTE.

- 7.1.1.3 BEKKERSDAL MAIN TAXI RANK KHOMO-EA-HLABA (Origin), LIBANON MINE TAXI RANK (Destination) -GPWRDMGWTS0513(1001H51001GZ00050376)FROM BEKEKRSDAL MAIN RANK, LOAD, TURN LEFT INTO KHOMO-EA-HLABA STREET, PROCEED TO R28 ROAD,TURN LEFT INTO R28, TURN RIGHT INTO VANDERBIJL STREET, TURN LEFT AND PROCEED OVER THE RAIL-WAY CROSSING,THEN TURN RIGHT AND LEFT THEN PROCEED STRAIGHT AND TURN RIGHT INTO BRIDGES STREET, PROCEED STRAIGHT TO LIBANON MINE TAXI RANK, DROP OFF AND LOAD RETURN USING SAME ROUTE BACK TO BEKKERSDAL
- 7.1.1.3 BEKKERSDAL MAIN TAXI RANK KHOMO-EA-HLABA (Origin), POORTJIE MAIN TAXI RANK (Destination) -GWRDMGWTS0539(1001H51001H000050377)FROM BEKKERSDAL KHOMO-EA-HLABA TAXI RANK, LOAD, TURN LEFT INTO KHOMO-EA-HLABA STREET, PROCEED AND TURN LEFT INTO R28, PROCEED PASS FOURWAY STOP (JHB-POTCH), PROCEED ON R28 AND ENTER POORTJIE MAIN TAXI RANK, DROP OFF AND LOAD AND BACK USING SAME ROUTE TO BEKKERSDAL VIA WESTONARIA
- 7.1.1.3 BEKKERSDAL MAIN TAXI RANK KHOMO-EA-HLABA (Origin), KLOOF MINE TAXI RANK (Destination) -GPWRDMGWTS0519(1001H51001GX00050378)FROM BEKKERSDAL MAIN RANK INTO KHOMO-EA-HLABA STREET, LOAD, TURN LEFT INTO R28, PROCEED PAST SIMUNYE SETTLEMENT INTO FOURWAY STOP, THEN TURN RIGHT INTO N12, PROCEED TILL PROTEA, DROP OFF AND LOAD ALONG THE ROAD, PROCEED TILL LIBANON PRIVATE ROAD, DROP OFF AND PICK UP ALONG THE ROAD, PROCEED AND TURN LEFT INTO GLENHARVIE PRIVATE ROAD, PROCEED AND TURN LEFT INTO BARNSKLOOF DRIVE, DROP OFF AND PICK UP NEXT TO TOTAL GARAGE, PROCEED AND DROP OFF ALONG THE ROAD TILL STOP SIGN, THEN TURN LEFT INTO WATERSKLOOF STREET, PROCEED PASSING FOUR-WAY STOP, TURN RIGHT INTO BLOMSKLOOF STREET, DROP OFF AND PICK UP AT SPAR, PROCEED AND TURN RIGHT INTO DEVILLIERS KLOOF STREET, DROP OFF AND PICK UP AT SPAR, PROCEED AND TURN RIGHT INTO DEVILLIERS KLOOF STREET, DROP OFF AND PICK UP TILL T-JUNCTION, TURN LEFT INTO PROTEA STREET, PROCEED AND DROP OFF/PICK UP TILL PINE STREET AND RETURN THE SAME ROUTE, TURN LEFT INTO GLENHARVIE/KLOOF PRIVATE ROAD, PROCEED PASS KLOOF MINE OFFICES, DROP OFF AND PICK UP ALONG THE ROAD, PROCEED TO THREE WAY STOP AND TURN LEFT INTO KLOOF MINE TAXI RANK, DROP OFF AND LOAD AND BACK THE SAME ROUTE.
- 7.1.1.3 BEKKERSDAL MAIN TAXI RANK KHOMO-EA-HLABA (Origin), ELISBURG MINE TAXI RANK (Destination) -GPWRDMGWTS0518(1000141001GW00050379)FROM BEKKERSDAL MAIN RANK INTO KHOMO-EA-HLABA STREET, LOAD; PROCEED TO R28 ROAD, TURN LEFT INTO R28, THEN PROCEED STRAIGHT AND CROSS THE FOUR WAY STOP, DROP OFF AND PICK UP, THEN TURN RIGHT INTO A ROAD WHICH PASSES HILLSHAVEN, THEN TURN LEFT INTO A ROAD LEADING TOWARD THE MINE AND TURN LEFT INTO A PRIVATE MINE ROAD LEADING TO ELISBURG MINE RANK AND RETURN THE SAME ROUTE

1) AOGPGP0110126 2) BS MPANZA 6809065085084 4	3) P.O.BOX 1174, WESTONARIA, WESTONARIA, 1780 GREATER WESTONARIA TRANSPORT SERVICES		
4) not available New OL	5) 1 x 21 (Seating)		
6)	Gazette Number: WR30 (18 Apr 2012)		

- 7.1.) Proposed List of Routes
- 7.1.1.) Minibus taxi-type service
- 7.1.1.1. BEKKERSDAL MAIN TAXI RANK KHOMO-EA-HLABA (Origin), ELISBURG MINE TAXI RANK (Destination) -GPWRDMGWTS0518(1000141001GW00050379)FROM BEKKERSDAL MAIN RANK INTO KHOMO-EA-HLABA STREET, LOAD; PROCEED TO R28 ROAD, TURN LEFT INTO R28, THEN PROCEED STRAIGHT AND CROSS THE FOUR WAY STOP, DROP OFF AND PICK UP, THEN TURN RIGHT INTO A ROAD WHICH PASSES HILLSHAVEN, THEN TURN LEFT INTO A ROAD LEADING TOWARD THE MINE AND TURN LEFT INTO A PRIVATE MINE ROAD LEADING TO ELISBURG MINE RANK AND RETURN THE SAME ROUTE
- 7.1.1.2. BEKKERSDAL MAIN TAXI RANK KHOMO-EA-HLABA (Origin), KLOOF MINE TAXI RANK (Destination) -GPWRDMGWTS0519(1001H51001GX00050378)FROM BEKKERSDAL MAIN RANK INTO KHOMO-EA-HLABA STREET, LOAD, TURN LEFT INTO R28, PROCEED PAST SIMUNYE SETTLEMENT INTO FOURWAY STOP, THEN TURN RIGHT INTO N12, PROCEED TILL PROTEA, DROP OFF AND LOAD ALONG THE ROAD, PROCEED TILL

LIBANON PRIVATE ROAD, DROP OFF AND PICK UP ALONG THE ROAD, PROCEED AND TURN LEFT INTO GLENHARVIE PRIVATE ROAD, PROCEED AND TURN LEFT INTO BARNSKLOOF DRIVE, DROP OFF AND PICK UP NEXT TO TOTAL GARAGE, PROCEED AND DROP OFF ALONG THE ROAD TILL STOP SIGN, THEN TURN LEFT INTO WATERSKLOOF STREET, PROCEED PASSING FOUR-WAY STOP, TURN RIGHT INTO BLOMSKLOOF STREET, DROP OFF AND PICK UP AT SPAR, PROCEED AND TURN RIGHT INTO DEVILLIERS KLOOF STREET, DROP OFF AND PICK UP TILL T-JUNCTION, TURN LEFT INTO PROTEA STREET, PROCEED AND DROP OFF/PICK UP TILL PINE STREET AND RETURN THE SAME ROUTE, TURN LEFT INTO GLENHARVIE/KLOOF PRIVATE ROAD, PROCEED PASS KLOOF MINE OFFICES, DROP OFF AND PICK UP ALONG THE ROAD, PROCEED TO THREE WAY STOP AND TURN LEFT INTO KLOOF MINE TAXI RANK, DROP OFF AND LOAD AND BACK THE SAME ROUTE.

- 7.1.1.3. BEKKERSDAL MAIN TAXI RANK KHOMO-EA-HLABA (Origin), POORTJIE MAIN TAXI RANK (Destination) -GWRDMGWTS0539(1001H51001H000050377)FROM BEKKERSDAL KHOMO-EA-HLABA TAXI RANK, LOAD, TURN LEFT INTO KHOMO-EA-HLABA STREET, PROCEED AND TURN LEFT INTO R28, PROCEED PASS FOURWAY STOP (JHB-POTCH), PROCEED ON R28 AND ENTER POORTJIE MAIN TAXI RANK, DROP OFF AND LOAD AND BACK USING SAME ROUTE TO BEKKERSDAL VIA WESTONARIA
- 7.1.1.4. WESTONARIA MAIN TAXI RANK (DAVIES STREET) (Origin), CARLETONVILLE MAIN TAXI RANK (Destination) -GPWRDMGWTS0528(1000VO10000M10051617)FROM DAVIES STREET TAXI RANK, LOAD, PROCEED INTO ALLEN STREET, TURN RIGHT INTO BOTHA STREET, TURN LEFT INTO LIBANON GOLD MINE PRIVATE ROAD, THEN TURN RIGHT INTO N12 (JOHANNESBURG-POTCHEFSTROOM ROAD), THEN TURN RIGHT INTO R501, PROCEED PASS COROBRICK, DROP OFF, PROCEED TO EAST-DRIEFONTEIN ROAD, DROP OFF, PROCEED TO WEST-DRIEFONTEIN ROAD, DROP OFF, PROCEED TO FOUR WAY STOP, TURN INTO AGNEW STREET, PROCEED OVER RAILWAY LINE INTO AGATE STREET,PROCEED PASS ANNAN ROAD, THEN TURN INTO ONYX AVENUE, THEN TURN LEFT INTO CARLETONVILLE TAXI RANK, DROP OFF AND LOAD. AND BACK SAME ROUTE.
- 7.1.1.5. BEKKERSDAL MAIN TAXI RANK KHOMO-EA-HLABA (Origin), LEEUDOORN MINE TAXI RANK (Destination) -GPWRDMGWTS0511(1001H51001GY00051613)FROM BEKKERSDAL MAIN TAXI RANK, LOAD, TURN RIGHT INTO KHOMO-EA-HLABA STREET, PROCEED TO R28 ROAD, TURN LEFT INTO R28, THEN TURN RIGHT INTO N12, LEADING TO POTCHEFSTROOM, THEN TURN LEFT INTO A PRIVATE ROAD, DROP OFF AND LOAD, PROCEED PASS GLENHARVIE, THEN TURN RIGHT INTO A PRIVATE ROAD LEADING TO LEEUDORN MINE TAXI RANK DROP OFF AND LOAD AND RETURN THE SAME ROUTE.
- 7.1.1.6. WESTONARIA MAIN TAXI RANK (DAVIES STREET) (Origin), LIBANON MINE TAXI RANK (Destination) -GPWRDMGWTS0514(1000VO1001GZ00051614)FROM WESTONARIA DAVIES STREET TAXI RANK, LOAD, TURN LEFT INTO PRESIDENT STYN STREET, TURN RIGHT INTO BOTHA STREET WHICH JOINS BRIDGES STREET, THEN PROCEED STRAIGHT TO LIBANON MINE TAXI RANK. DROP OFF AND LOAD. AND RETURN THE SAME ROUTE
- 7.1.1.7. WESTONARIA MAIN TAXI RANK (DAVIES STREET) (Origin), RANDFONTEIN STATION MAIN TAXI RANK (Destination) - GPWRDMGWTS0526(1001GT1001G110050407)FROM FORBES STREET TAXI RANK, LOAD, PROCEED INTO FORBES STREET, PROCEED INTO BOTHA STREET, PROCEED UP TO EDWARDS STREET, TURN RIGHT INTO R28, PROCEED TO PEZVALLEY ROAD, DROP OFF, PROCEED TO SEGAETSHO ROAD DROP OFF, PROCEED TO NGQONYELA STREET, DROP OFF, PROCEED TO FOUR-WAY STOP, DROP OFF, PROCEED TO MAIN REEF ROAD IN RANDFONTEIN, TURN LEFT INTO TWEEDE STREET, TURN RIGHT INTO VILLAGE STREET, DROP OFF, PROCEED TO SUTHERLAND STREET, TURN LEFT INTO RANDFONTEIN STATION TAXI RANK, DROP OFF AND LOAD AND RETURN THE SAME ROUTE.
- 7.1.1.8. WESTONARIA MAIN TAXI RANK (DAVIES STREET) (Origin), VENTERSPOST AND TOWNSHIP PICK UP POINT NEXT TO POST OFFICE (Destination) - GPWRDMGWTS0520(1001GU1001H100050406)FROM WESTONARIA FORBES RANK, LOAD, TURN LEFT INTO FORBES STREET, THEN LEFT INTO CONDRINGTON STREET, THEN RIGHT OVER THE RAILWAY CROSSING, PROCEED AND TURN LEFT INTO VANDERBIJL STREET, PROCEED STRAIGHT TO VENTERPOST MINE, DROP OFF AND LOAD, THEN PROCEED TO VENTERPOST TOWNSHIP, DROP OFF AND LOAD. AND RETURN THE SAME ROUTE.
- 7.1.1.9. WESTONARIA MAIN TAXI RANK (DAVIES STREET) (Origin), KLOOF MINE TAXI RANK (Destination) -GPWRDMGWTS0510(1000VO1001GX00050404)FROM WESTONARIA DAVIES STREET TAXI RANK, LOAD, TURN LEFT INTO PRESIDENT STYN STREET, TURN RIGHT INTO VAN RIEBEECK STREET, TURN RIGHT INTO JAN BLIGNAUT STREET, THEN TURN RIGHT INTO N12 LEADING TO POTCHEFSTROOM, THEN TURN LEFT INTO A PRIVATE ROAD, DROP OFF AND PICK UP, TURN LEFT INTO BURNSKLOOF DRIVE, DROP OFF NEXT TO TOTAL GARAGE, PROCEED AND TURN LEFT INTO WATERKLOOF STREET, PROCEED PASS FOURWAY STOP, TURN RIGHT INTO BLOMSKLOOF DRIVE, PROCEED AND DROP OFF AND PICK UP AT SPAR, PROCEED AND TURN RIGHT INTO BULLIERSKLOOF STREET, DROP OFF, PROCEED AND TURN LEFT INTO PROTEA AVENUE, DROP OFF, TURN BACK AT PINE STREET AND RETURN ALONG PROTEA AVENUE, TURN LEFT INTO

GLENHARVIE ROAD, PROCEED PASS KLOOF MINE MAIN OFFICES, PROCEED AND TURN LEFT NEXT TO THE KLOOF OLD POST OFFICES, PROCEED AND TURN RIGHT INTO THE MINE MAIN GATE, PROCEED INTO THE MINE TAXI RANK, DROP OFF AND LOAD.RETURN THE SAME ROUTE

- 7.1.1.1 WESTONARIA MAIN TAXI RANK (EDWARD STREET) (Origin), COOKE 3 MINE TAXI RANK (Destination) -GPWRDMGWTS0527(1001GU1001HB10050405)FROM WESTONARIA EDWARD STREET MAIN TAXI RANK, LOAD, TURN RIGHT FORBES STREET, PROCEED AND TURN LEFT INTO VAN REEBIEK STREET, TURN LEFT INTO NEPTUNUS STREET, TURN RIGHT INTO R28, TURN LEFT INTO N12, PROCEED PASS SIMUNYE EXT 4, TURN LEFT INTO COOK SECTION PRIVATE RD, PROCEED ACROSS RAILWAY LINE, PROCEED AND ENTER COOK 3 MINE TAXI RANK, DROP OFF AND LOAD. RETURN THE SAME ROUTE
- 7.1.1.1 WESTONARIA MAIN TAXI RANK (DAVIES STREET) (Origin), LENASIA & BARA STATION MAIN TAXI RANK (TRADE ROUTE MALL) (Destination) GPWRDMGWTS0522(1000VO1001H300050403)FROM WESTONARIA DAVIES STREET RANK, LOAD, PROCEED INTO PRESIDENT STREET, PROCEED INTO VAN RIEBEECK STREET, PROCEED INTO NEPUTUNUS STREET, TURN RIGHT INTO R28, THEN LEFT INTO N12, PROCEED TO ZUURBEKOM GARAGE, DROP OFF AND LOAD, PROCEED INTO R558, LEADING TO LENASIA, PROCEED OVER THE RAILWAY CROSSING, PROCEED TO TRADE ROUTE MALL MAIN RANK, DROP OFF BACK, RETURN BACK TO N12 LEADING TO JOHANNESBURG, THEN TURN LEFT INTO OLD POTCHEFSTROOM ROAD, PROCEED TO PROTEA GARDEN MALL, DROP OFF, PROCEED TO MOROKA POLICE STATION, DROP OFF ALONG THE ROAD, PROCEED TO BARAGWANATH TAXI RANK, DROP OFF AND LOAD. AND RETURN THE SAME ROUTE
- 7.1.1.1 WESTONARIA MAIN TAXI RANK (DAVIES STREET) (Origin), ELISBURG MINE TAXI RANK (Destination) -GPWRDMGWTS0509(1000VO1001GW00050402)FROM WESTONARIA DAVIES STREET RANK, LOAD, PROCEED INTO PRESIDENT STREET, PROCEED INTO VAN RIEBEECK STREET, PROCEED INTO NEPTUNUS STREET, THEN TURN RIGHT INTO R28, PROCEED PASS FOUR WAY STOP, DROP OFF AND PICK UP ALONG R28, PROCEED INTO R28 ROAD LEADING TO VEREENIGING, THEN TURN RIGHT INTO A PRIVATE ROAD PASSING HILLSHAVEN, DROP OFF AND PICK UP, THEN PROCEED INTO D1520 ROAD, TURN LEFT INTO A PRIVATE ROAD LEADING TO ELISBURG MINE TAXI RANK. DROP OFF AND LOAD AND RETURN THE SAME ROUTE.
- 7.1.1.1 BEKKERSDAL MAIN TAXI RANK KHOMO-EA-HLABA (Origin), WESTERN AREAS MINE MAIN TAXI RANK (Destination) - GPWRDMGWTS0538(1000VO1001GV00050401)FROM BEKKERSDAL MAIN TAXI RANK, LOAD, TURN LEFT INTO KHOMO-EA-HLABA STREET, TURN LEFT INTO R28, PROCEED PAST SIMUNYE SETTLEMENT, TURN LEFT INTO N12, THEN TURN RIGHT INTO PRIVATE ROAD LEADING TO WESTERN AREAS MINE TAXI RANK, DROP OFF AND LOAD. AND RETURN THE SAME ROUTE
- 7.1.1.1 WESTONARIA MAIN TAXI RANK (DAVIES STREET) (Origin), POORTJIE MAIN TAXI RANK (Destination) -GPWRDMGWTS0515(1000VO1001H000050400)FROM WESTONARIA DAVIES STREET RANK, LOAD, PROCEED INTO PRESIDENT STREET, PROCEED INTO NEPTUNUS STREET, THEN TURN RIGHT INTO R28, PROCEED PASS FOUR WAY STOP, ALONG R28 DROP OFF, PROCEED TO ENGEN GARAGE DROP OFF AND PICK UP, PROCEED TO JACHFONTEIN, DROP OFF AND PICK UP, PROCEED AND TURN LEFT INTO A ROAD LEADING TO POORTJIE MAIN RANK, DROP OFF AND LOAD AND RETURN THE SAME ROUTE
- 7.1.1.1 BEKKERSDAL MAIN TAXI RANK KHOMO-EA-HLABA (Origin), RANDFONTEIN STATION MAIN TAXI RANK (Destination) - GPWRDMGWTS0525(1000141001G110050398)FROM KHOMO-EA-HLABA STREET, LOAD, TURN RIGHT INTO R28 TO RANDFONTEIN, PROCEED TO PELZVALLEY ROAD, DROP OFF AND PICK UP ALONG THE ROAD, PROCEED TO SEGAETSHO ROAD, DROP OFF AND PICK UP, PROCEED TO NGQONYELA STREET, DROP OFF AND PICK UP, PROCEED TO FOUR WAY STOP, DROP OFF, PROCEED TO RANDFONTEIN MAIN REEF ROAD, TURN LEFT INTO TWEEDE STREET, AND TURN RIGHT INTO VILLAGE STREET, DROP OFF, PROCEED TO SUTHERLAND STREET, TURN LEFT AND ENTER RANDFONTEIN STATION MAIN TAXI RANK, DROP OFF AND LOAD AND RETURN SAME ROUTE.
- 7.1.1.1 WESTONARIA MAIN TAXI RANK (DAVIES STREET) (Origin), LEEUDOORN MINE TAXI RANK (Destination) -GPWRDMGWTS0512(1000VO1001GY00050399)FROM WESTONARIA DAVIES STREET MAIN RANK, LOAD, TURN LEFT INTO PRESIDENT STEIN STREET, PROCEED AND TURN RIGHT INTO VAN BIEBEEK STREET, TURN RIGHT INTO JAN BLIGNAUT ROAD, PROCEED AND JOIN N12 LEADING TO POTCEFSTROOM, THEN TURN LEFT INTO A PRIVATE ROAD, DROP OFF AND LOAD, PROCEED PASS GLENHARVIE, THEN TURN RIGHT INTO A PRIVATE ROAD LEADING TO LEEUDORN MINE TAXI RANK, DROP OFF AND LOAD AND RETURN THE SAME ROUTE

- 7.1.1.1 BEKKERSDAL MAIN TAXI RANK KHOMO-EA-HLABA (Origin), MACHAENENG TAXI RANK (Destination) -GPWRDMGWTS0547(1000141001H800050395)FROM BEKKERSDAL TAXI RANK, LOAD, TURN LEFT INTO KHOMO-EA-HLABA STREET, PROCEED AND TURN LEFT INTO R28 TO VEREENIGING, PROCEED AND PASS THE JHB-POTCH FOUR-WAY STOP. PROCEED ON R28 AND TURN LEFT INTO GOLDEN HIGHWAY, AND TURN RIGHT INTO EVATON. COLLECT HAWKERS FROM THE FOLLOWING ADDRESS – 293 AVENDAL RD, 276 BATES ROAD, 293 WEST ROAD, 380 AVONDAL ROAD, 277 AVONDAL RD BACK THE SAME ROUTE
- 7.1.1.1 WESTONARIA MAIN TAXI RANK (FORGES STREET) (Origin), RANDFONTEIN STATION MAIN TAXI RANK (Destination) - GPWRDMGWTS0501(1001GT1001G110050397)FROM WESTONARIA FORBES STREET MAIN TAXI RANK, LOAD, PROCEED INTO FORBES STREET, PROCEED INTO BOTHA STREET, PROCEED TO EDWARD STREET, PROCEED INTO R28, DROP-OFF AND LOAD NEXT TO SEGAETSHO ROAD, PROCEED TO NGQONYELA STREET, DROP -OFF AND PICK UP, PROCEED TO FOUR WAYS STOP, DROP OFF, PROCEED TO RANDFONTEIN MAIN REEF ROAD AND THEN TURN LEFT INTO TWEEDE STREET, TURN RIGHT INTO VILLAGE STREET, DROP OFF, PROCEED TO SUTHERLAND STREET, TURN RIGHT INTO RANDFONTEIN STATION MAIN TAXI RANK, DROP OFF AND LOAD. RETURN THE SAME ROUTE
- 7.1.1.1 BEKKERSDAL MAIN TAXI RANK KHOMO-EA-HLABA (Origin), JOHANNESBURG WANDERES MAIN RANK (Destination) - GPWRDMGWTS0524(1000141001H600050394)FROM BEKKERSDAL TAXI RANK, LOAD, PROCEED INTO KHOMO-EA-HLABA STREET, PROCEED PASS BEKKERSDAL WEST CLINIC UNTIL STOP SIGN, TURN RIGHT INTO R28. AT THE FOUR-WAY STOP, TURN LEFT INTO N12, PROCEED PASS ZUURBEKOM GARAGE, DROP OFF AND PICK UP, PROCEED TO LENZ N12 ROBOT, DROP OFF ALONG THE ROAD, PROCEED PASS THE SOWETO TURN-OFF, PROCEED ON N12, TURN LEFT INTO M2 EAST AND THEN TURN INTO RISSIK STREET. TURN RIGHT INTO BREE STREET AND THEN TURN LEFT INTO WANDERERS STREET, PROCEED AND ENTER WANDERES TAXI RANK. DROP OFF AND LOAD AND BACK THE SAME ROUTE.
- 7.1.1.2 BEKKERSDAL MAIN TAXI RANK KHOMO-EA-HLABA (Origin), CARLETONVILLE MAIN TAXI RANK (Destination) -GPWRDMGWTS0529(10001410000M10050393)FROM BEKKERSDAL TAXI RANK ON KHOMO-EA-HLABA STREET, LOAD, TURN LEFT INTO R28, PROCEED PAST SIMUNYE SETTLEMENT UNTIL FOURWAY STOP (JOHANNESBURG-POTCHEFSTROOM). TURN RIGHT INTO N12 WEST, PROCEED AND TURN RIGHT INTO R501, PROCEED TO COROBRICK, DROP OFF, PROCEED TO EAST-DRIEFONTEIN ROAD, DROP OFF, PROCEED TO WEST-DRIEFONTEIN ROAD, DROP OFF, PROCEED TO FOURWAY STOP, TURN RIGHT INTO AGNEW ROAD, PROCEED OVER RAILWAY LINE INTO AGATE STREET, PROCEED PASS ANNAN ROAD, THEN TURN INTO ONXY AVENUE, AND THEN TURN LEFT INTO CARLETONVILLE TAXI RANK, DROP OFF AND LOAD AND BACK THE SAME ROUTE
- 7.1.1.2 BEKKERSDAL MAIN TAXI RANK KHOMO-EA-HLABA (Origin), WESTONARIA MAIN TAXI RANK (EDWARD STREET) (Destination) - GPWRDMGWTS0505(1000141001GU00050392)FROM BEKKERSDAL MAIN TAXI RANK, LOAD, TURN RIGHT INTO KHOMO-EA-HLABA STREET, PROCEED AND TURN LEFT INTO R28, PROCEED AND TURN RIGHT INTO VAN DER BEIJL STREET. DROP OFF AND PICK UP, PROCEED TO GRINAKER, DROP OFF AND PICK UP, THEN TURN LEFT TO RAILWAY CROSSING, THEN TURN RIGHT INTO INDUSTRIAL AREA INTO DARFCALL STREET, PROCEED AND TURN LEFT INTO EDWARD AVENUE, PROCEED AND TURN RIGHT INTO THE WESTONARIA EDWARD STREET TAXI RANK. DROP OFF AND LOAD.

RETURN THE SAM EROUTE

ALTERNATIVELY: FROM R28, DROP OFF AT REAKAGA ROAD, PROCEED AND TURN BACK INTO EDWARD STREET, PROCEED ON EDWARD AND DROP OFF ALONG THE ROAD, PROCEED UNTIL YOU EBTER THE WESTONARION EDWARD STREET TAXI RANK

- 7.1.1.2 BEKKERSDAL MAIN TAXI RANK KHOMO-EA-HLABA (Origin), WESTERN AREAS MINE MAIN TAXI RANK (Destination) - GPWRDMGWTS0517(1000141001GV00050391)FROM BEKKERSDAL MAIN RANK KHOMO-EA-HLABA STREET, LOAD,TURN LEFT INTO R28 PROCEED, PROCEED PAST SIMUNYE SETTLEMENT, PROCEED TO FOUR WAY STOP, DROP OFF AND LOAD THEN TURN LEFT INTO N12, THEN TURN RIGHT INTO A PRIVATE ROAD LEADING STRAIGHT TO WESTERN AREAS MINE TAXI RANK, DROP OFF AND LOAD AND RETURN THE SAME ROUTE
- 7.1.1.2 BEKKERSDAL MAIN TAXI RANK KHOMO-EA-HLABA (Origin), COOKE 1, 2,3 & DOORNKOP MINE TAXI RANK (Destination) - GPWRDMGWTS0530(1000141001HA10050389)FROM BEKKERSDAL MAIN RANK, LOAD, TURN LEFT INTO KHOMO-EA-HLABA STREET, TURN LEFT INTO PANYA-PANYA STREET, THEN PROCEED TOWARDS THE NORTH-WEST, EXIT INTO THE ROAD BETWEEN R28 & R559, THEN TURN RIGHT INTO COOKE 2 MINE RANK, DROP OFF AND LOAD, PROCEED TO COOKE 3 MINE RANK, DROP OFF AND LOAD,PROCEED TO COOKE 1 MINE RANK, DROP OFF AND LOAD,RETURN BACK TO R559, PROCEED AND TURN LEFT INTO R558, PROCEED AND

RETURN THE SAME ROUTE TO BEKKERSDAL

- 7.1.1.2 BEKKERSDAL MAIN TAXI RANK KHOMO-EA-HLABA (Origin), LENASIA & BARA MAIN TAXI RANK (STATRADE ROUTE MALL) (Destination) - GPWRDMGWTS0521(1000141001H200050390)FROM BEKKERSDAL MAIN RANK, RIGHT INTO KHOMO-EA-HLABA STREET, LOAD, THEN TURN LEFT INTO R28, THEN TURN LEFT INTO N12 LEADING TO JOHANNESBURG, THEN TURN RIGHT INTO R558 LEADING TO LENASIA, THEN TURN LEFT AND PROCEED OVER THE RAILWAY CROSSING, PROCEED TO MAIN RANK TRADE ROUTE MALL, DROP OFF, THEN BACK TO N12 LEADING TO JOHANNESBURG, THEN TURN LEFT INTO OLD POTCHEFSTROOM ROAD, STRAIGHT, PASS PROTEA GARDENS MALL, DROP OFF, PROCEED TO MOROKA POLICE STATION, DROP OFF ALONG THE ROAD, PROCEED TO PIMVILLE, DROP OFF, PROCEED TO BARAGWANATH TAXI RANK, DROP OFF AND LOAD AND RETURN THE SAME ROUTE.
- 7.1.1.2 BEKKERSDAL MAIN TAXI RANK KHOMO-EA-HLABA (Origin), ELISBURG MINE TAXI RANK (Destination) -GPWRDMGWTS0537(1000141001GW00050386)FROM BEKKERSDAL MAIN RANK, LOAD, TURN LEFT INTO KHOMO-EA-HLABA STREET, PROCEED AND TURN LEFT INTO R28,TURN RIGHT INTO N12, PROCEED STRAIGHT UNTIL TURNING RIGHT INTO ROAD PASSING HILLSHAVEN, TURN LEFT INTO ROAD LEADING TO ELISBURG MINE TAXI RANK, DROP OFF AND LOAD AND RETURN BACK TO BEKKERSDAL PASS WESTONARIA
- 7.1.1.2 BEKKERSDAL MAIN TAXI RANK KHOMO-EA-HLABA (Origin), VENTERSPOST AND TOWNSHIP PICK UP POINT NEXT TO POST OFFICE (Destination) - GPWRDMGWTS0532(1000141001H100050387)FROM BEKKERSDAL MAIN RANK, LOAD, TURN LEFT INTO KHOMO-EA-HLABA STREET, PROCEED STRAIGHT AND PASS THE R28, TURN RIGHT INTO A ROAD LEADING TO VENTERSPOST, PROCEED AND DROP OFF AT STOP SIGN, TURN RIGHT INTO VENTERSPOST PRIVATE ROAD, PROCEED AND ENTER VENTERSPOST TOWNSHIP TEMPORARY TAXI RANK NEXT TO POST OFFICE, DROP OFF AND LOAD. RETURN BACK THE SAME ROUTE
- 7.1.1.2 BEKKERSDAL MAIN TAXI RANK KHOMO-EA-HLABA (Origin), LERATON HOSPITAL TAXI RANK (Destination) -GPWRDMGWTS0531(1000141001H910050388)FROM BEKKERSDAL MAIN RANK, LOAD, TURN LEFT INTO KHOMO-EA-HLABA STREET, TURN LEFT INTO PANYA-PANYA STREET, PROCEED TO THE NORTH WEST EXIT, TURN RIGHT INTO THE ROAD BETWEEN R28 & R558, THEN STRAIGHT AND TURN LEFT INTO R559. THEN STRAIGHT AND PASS A FOURWAY STOP, AND LEFT INTO LERATONG HOSPITAL MAIN TAXI RANK, DROP OFF AND LOAD. AND RETURN SAME ROUTE
- 7.1.1.2 BEKKERSDAL MAIN TAXI RANK KHOMO-EA-HLABA (Origin), KLOOF MINE TAXI RANK (Destination) -GWRDMGWTS0536(1000141001GX00050384)FROM BEKKERSDAL MAIN RANK, LOAD, TURN LEFT INTO KHOMO-EA-HLABA STREET, PROCEED AND TURN LEFT INTO R28, TURN RIGHT INTO N12, THEN TURN LEFT INTO ROAD PASSING GLENHARVIE, THEN TURN LEFT INTO PRIVATE ROAD LEADING STRAIGHT TO KLOOF MINE TAXI RANK, DROP OFF AND LOAD AND RETURN BACK SAME ROUTE
- 7.1.1.2 BEKKERSDAL MAIN TAXI RANK KHOMO-EA-HLABA (Origin), LIBANON MINE TAXI RANK (Destination) -GPWRDMGWTS0534(1000141001GZ00050383)FROM BEKEKRSDAL MAIN RANK, LOAD, TURN LEFT INTO KHOMO-EA-HLABA STREET, PROCEED AND TURN LEFT INTO R28, TURN RIGHT INTO VANDERBIJL STREET, TURN LEFT AND PROCEED OVER RAILWAY LINE, TURN RIGHT INTO BRIDGES STREET, THEN PROCEED STRAIGHT TO LIBANON MINE TAXI RANK, DROP OFF AND LOAD RETURN USING SAME ROUTE BACK TO BEKKERSDAL
- 7.1.1.3 WESTONARIA MAIN TAXI RANK (DAVIES STREET) (Origin), WESTERN AREAS MINE MAIN TAXI RANK (Destination) - GPWRDMGWTS0508(1000141001GV00050381)FROM WESTONARIA DAVIES STREET RANK, LOAD, PROCEED INTO PRESIDENT STREET, PROCEED INTO VAN RIEBECK STREET, PROCEED INTO NEPTUNUS STREET, THEN TURN RIGHT INTO R28, PROCEED AND TURN LEFT INTO N12, THEN TURN RIGHT INTO A PRIVATE ROAD LEADING STRAIGHT TO WESTERN AREAS MINE TAXI RANK, DROP OFF AND LOAD AND RETURN THE SAME ROUTE.
- 7.1.1.3 BEKKERSDAL MAIN TAXI RANK KHOMO-EA-HLABA (Origin), LEEUDOORN MINE TAXI RANK (Destination) -GPWRDMGWTS0533(1000141001GY00050382)FROM BEKKERSDAL MAIN RANK, LOAD, TURN LEFT INTO KHOMO-EA-HLABA STREET, PROCEED AND TURN LEFT INTO R28, THEN TURN RIGHT INTO N12, TURN LEFT INTO PRIVATE ROAD PASSING GLENHARVIE, THEN TURN RIGHT INTO LEEUDORN MINE TAXI RANK, DROP OFF AND LOAD. AND RETURN SAME ROUTE
- 7.1.1.3 BEKKERSDAL MAIN TAXI RANK KHOMO-EA-HLABA (Origin), LIBANON MINE TAXI RANK (Destination) -GPWRDMGWTS0513(1001H51001GZ00050376)FROM BEKEKRSDAL MAIN RANK, LOAD, TURN LEFT INTO

KHOMO-EA-HLABA STREET, PROCEED TO R28 ROAD, TURN LEFT INTO R28, TURN RIGHT INTO VANDERBIJL STREET, TURN LEFT AND PROCEED OVER THE RAIL-WAY CROSSING, THEN TURN RIGHT AND LEFT THEN PROCEED STRAIGHT AND TURN RIGHT INTO BRIDGES STREET, PROCEED STRAIGHT TO LIBANON MINE TAXI RANK, DROP OFF AND LOAD RETURN USING SAME ROUTE BACK TO BEKKERSDAL

7.1.1.3 BEKKERSDAL MAIN TAXI RANK KHOMO-EA-HLABA (Origin), POORTJIE MAIN TAXI RANK (Destination) -GPWRDMGWTS0516(1000141001H000050380)FROM BEKKERSDAL MAIN RANK KHOMO-EA-HLABA STREET, LOAD, TURN LEFT INTO R28, PROCEED PAST SIMUNYE SETTLEMENT, PROCEED PASS FOUR WAY STOP, PROCEED ALONG R28 TO ENGEN GARAGE, DROP OFF AND PICK UP, THEN PROCEED STRAIGHT ALONG A ROAD LEADING TO VEREENIGING THEN TURN LEFT INTO A ROAD LEADING TO POORTJIE TAXI RANK, DROP OFF AND LOAD AND RETURN THE SAME ROUTE.

1) AOGPGP0110137 2) SC NXUMALO 620424534808 1	3) 20 DAVIES STREET, WESTONARIA, WESTOARIA, 1779 GREATER WESTONARIA TRANSPORT SERVICES	
 not available New OL 6) 	5) 1 x 13 (Seating) Gazette Number: WR30 (18 Apr 2012)	

7.1.) Proposed List of Routes

- 7.1.1.) Minibus taxi-type service
- 7.1.1.1. BEKKERSDAL MAIN TAXI RANK KHOMO-EA-HLABA (Origin), POORTJIE MAIN TAXI RANK (Destination) -GPWRDMGWTS0516(1000141001H000050380)FROM BEKKERSDAL MAIN RANK KHOMO-EA-HLABA STREET, LOAD, TURN LEFT INTO R28, PROCEED PAST SIMUNYE SETTLEMENT, PROCEED PASS FOUR WAY STOP, PROCEED ALONG R28 TO ENGEN GARAGE, DROP OFF AND PICK UP, THEN PROCEED STRAIGHT ALONG A ROAD LEADING TO VEREENIGING THEN TURN LEFT INTO A ROAD LEADING TO POORTJIE TAXI RANK, DROP OFF AND LOAD AND RETURN THE SAME ROUTE.
- 7.1.1.2. BEKKERSDAL MAIN TAXI RANK KHOMO-EA-HLABA (Origin), LEEUDOORN MINE TAXI RANK (Destination) -GPWRDMGWTS0533(1000141001GY00050382)FROM BEKKERSDAL MAIN RANK, LOAD, TURN LEFT INTO KHOMO-EA-HLABA STREET, PROCEED AND TURN LEFT INTO R28, THEN TURN RIGHT INTO N12, TURN LEFT INTO PRIVATE ROAD PASSING GLENHARVIE, THEN TURN RIGHT INTO LEEUDORN MINE TAXI RANK, DROP OFF AND LOAD. AND RETURN SAME ROUTE
- 7.1.1.3. WESTONARIA MAIN TAXI RANK (DAVIES STREET) (Origin), WESTERN AREAS MINE MAIN TAXI RANK (Destination) - GPWRDMGWTS0508(1000141001GV00050381)FROM WESTONARIA DAVIES STREET RANK, LOAD, PROCEED INTO PRESIDENT STREET, PROCEED INTO VAN RIEBECK STREET, PROCEED INTO NEPTUNUS STREET, THEN TURN RIGHT INTO R28, PROCEED AND TURN LEFT INTO N12, THEN TURN RIGHT INTO A PRIVATE ROAD LEADING STRAIGHT TO WESTERN AREAS MINE TAXI RANK, DROP OFF AND LOAD AND RETURN THE SAME ROUTE.
- 7.1.1.4. BEKKERSDAL MAIN TAXI RANK KHOMO-EA-HLABA (Origin), LIBANON MINE TAXI RANK (Destination) -GPWRDMGWTS0534(1000141001GZ00050383)FROM BEKEKRSDAL MAIN RANK, LOAD, TURN LEFT INTO KHOMO-EA-HLABA STREET, PROCEED AND TURN LEFT INTO R28, TURN RIGHT INTO VANDERBIJL STREET, TURN LEFT AND PROCEED OVER RAILWAY LINE, TURN RIGHT INTO BRIDGES STREET, THEN PROCEED STRAIGHT TO LIBANON MINE TAXI RANK, DROP OFF AND LOAD RETURN USING SAME ROUTE BACK TO BEKKERSDAL
- 7.1.1.5. BEKKERSDAL MAIN TAXI RANK KHOMO-EA-HLABA (Origin), KLOOF MINE TAXI RANK (Destination) -GWRDMGWTS0536(1000141001GX00050384)FROM BEKKERSDAL MAIN RANK, LOAD, TURN LEFT INTO KHOMO-EA-HLABA STREET, PROCEED AND TURN LEFT INTO R28, TURN RIGHT INTO N12, THEN TURN LEFT INTO ROAD PASSING GLENHARVIE, THEN TURN LEFT INTO PRIVATE ROAD LEADING STRAIGHT TO KLOOF MINE TAXI RANK, DROP OFF AND LOAD AND RETURN BACK SAME ROUTE
- 7.1.1.6. BEKKERSDAL MAIN TAXI RANK KHOMO-EA-HLABA (Origin), LERATON HOSPITAL TAXI RANK (Destination) -GPWRDMGWTS0531(1000141001H910050388)FROM BEKKERSDAL MAIN RANK, LOAD, TURN LEFT INTO KHOMO-EA-HLABA STREET, TURN LEFT INTO PANYA-PANYA STREET, PROCEED TO THE NORTH WEST EXIT, TURN RIGHT INTO THE ROAD BETWEEN R28 & R558, THEN STRAIGHT AND TURN LEFT INTO R559. THEN STRAIGHT AND PASS A FOURWAY STOP, AND LEFT INTO LERATONG HOSPITAL MAIN TAXI RANK, DROP OFF AND LOAD.

AND RETURN SAME ROUTE

- 7.1.1.7. BEKKERSDAL MAIN TAXI RANK KHOMO-EA-HLABA (Origin), ELISBURG MINE TAXI RANK (Destination) -GPWRDMGWTS0537(1000141001GW00050386)FROM BEKKERSDAL MAIN RANK, LOAD, TURN LEFT INTO KHOMO-EA-HLABA STREET, PROCEED AND TURN LEFT INTO R28,TURN RIGHT INTO N12, PROCEED STRAIGHT UNTIL TURNING RIGHT INTO ROAD PASSING HILLSHAVEN, TURN LEFT INTO ROAD LEADING TO ELISBURG MINE TAXI RANK, DROP OFF AND LOAD AND RETURN BACK TO BEKKERSDAL PASS WESTONARIA
- 7.1.1.8. BEKKERSDAL MAIN TAXI RANK KHOMO-EA-HLABA (Origin), VENTERSPOST AND TOWNSHIP PICK UP POINT NEXT TO POST OFFICE (Destination) - GPWRDMGWTS0532(1000141001H100050387)FROM BEKKERSDAL MAIN RANK, LOAD, TURN LEFT INTO KHOMO-EA-HLABA STREET, PROCEED STRAIGHT AND PASS THE R28, TURN RIGHT INTO A ROAD LEADING TO VENTERSPOST, PROCEED AND DROP OFF AT STOP SIGN, TURN RIGHT INTO VENTERSPOST PRIVATE ROAD, PROCEED AND ENTER VENTERSPOST TOWNSHIP TEMPORARY TAXI RANK NEXT TO POST OFFICE, DROP OFF AND LOAD. RETURN BACK THE SAME ROUTE
- 7.1.1.9. BEKKERSDAL MAIN TAXI RANK KHOMO-EA-HLABA (Origin), CARLETONVILLE MAIN TAXI RANK (Destination) -GPWRDMGWTS0535(10001410000M10050385)FROM BEKKERSDAL MAIN RANK, LOAD, TURN LEFT INTO KHOMO-EA-HLABA STREET, PROCEED AND TURN LEFT INTO R28, PROCEED TILL FOUR-WAY STOP (JHB-POTCH), TURN RIGHT INTO N12 WEST, PROCEED AND TURN RIGHT INTO R501, PROCEED UNTIL FOUR-WAY STOP, TURN RIGHT INTO ADNEW STREET, PROCEED OVER RAILWAY LINE INTO AGATE STREET, PROCEED ACROSS ANNAN ROAD, PROCEED INTO ONXY AVENUE, THEN TURN LEFT INTO CARLETONVILLE TAXI RANK, DROP OFF AND LOAD AND BACK THE SAME ROUTE
- 7.1.1.1 BEKKERSDAL MAIN TAXI RANK KHOMO-EA-HLABA (Origin), LENASIA & BARA MAIN TAXI RANK (STATRADE ROUTE MALL) (Destination) - GPWRDMGWTS0521(1000141001H200050390)FROM BEKKERSDAL MAIN RANK, RIGHT INTO KHOMO-EA-HLABA STREET, LOAD, THEN TURN LEFT INTO R28, THEN TURN LEFT INTO N12 LEADING TO JOHANNESBURG, THEN TURN RIGHT INTO R558 LEADING TO LENASIA, THEN TURN LEFT AND PROCEED OVER THE RAILWAY CROSSING, PROCEED TO MAIN RANK TRADE ROUTE MALL, DROP OFF, THEN BACK TO N12 LEADING TO JOHANNESBURG, THEN TURN LEFT INTO OLD POTCHEFSTROOM ROAD, STRAIGHT, PASS PROTEA GARDENS MALL, DROP OFF, PROCEED TO MOROKA POLICE STATION, DROP OFF ALONG THE ROAD, PROCEED TO PIMVILLE, DROP OFF, PROCEED TO BARAGWANATH TAXI RANK, DROP OFF AND LOAD AND RETURN THE SAME ROUTE.
- 7.1.1.1 BEKKERSDAL MAIN TAXI RANK KHOMO-EA-HLABA (Origin), COOKE 1, 2,3 & DOORNKOP MINE TAXI RANK (Destination) - GPWRDMGWTS0530(1000141001HA10050389)FROM BEKKERSDAL MAIN RANK, LOAD, TURN LEFT INTO KHOMO-EA-HLABA STREET, TURN LEFT INTO PANYA-PANYA STREET, THEN PROCEED TOWARDS THE NORTH-WEST, EXIT INTO THE ROAD BETWEEN R28 & R559, THEN TURN RIGHT INTO COOKE 2 MINE RANK, DROP OFF AND LOAD, PROCEED TO COOKE 3 MINE RANK, DROP OFF AND LOAD,PROCEED TO COOKE 1 MINE RANK, DROP OFF AND LOAD, RETURN BACK TO R559, PROCEED AND TURN LEFT INTO R558, PROCEED AND RETURN THE SAME ROUTE TO BEKKERSDAL
- 7.1.1.1 BEKKERSDAL MAIN TAXI RANK KHOMO-EA-HLABA (Origin), WESTERN AREAS MINE MAIN TAXI RANK (Destination) - GPWRDMGWTS0517(1000141001GV00050391)FROM BEKKERSDAL MAIN RANK KHOMO-EA-HLABA STREET, LOAD,TURN LEFT INTO R28 PROCEED, PROCEED PAST SIMUNYE SETTLEMENT, PROCEED TO FOUR WAY STOP, DROP OFF AND LOAD THEN TURN LEFT INTO N12, THEN TURN RIGHT INTO A PRIVATE ROAD LEADING STRAIGHT TO WESTERN AREAS MINE TAXI RANK, DROP OFF AND LOAD AND RETURN THE SAME ROUTE
- 7.1.1.1 BEKKERSDAL MAIN TAXI RANK KHOMO-EA-HLABA (Origin), WESTONARIA MAIN TAXI RANK (EDWARD STREET) (Destination) - GPWRDMGWTS0505(1000141001GU00050392)FROM BEKKERSDAL MAIN TAXI RANK, LOAD, TURN RIGHT INTO KHOMO-EA-HLABA STREET, PROCEED AND TURN LEFT INTO R28, PROCEED AND TURN RIGHT INTO VAN DER BEIJL STREET. DROP OFF AND PICK UP, PROCEED TO GRINAKER, DROP OFF AND PICK UP, THEN TURN LEFT TO RAILWAY CROSSING, THEN TURN RIGHT INTO INDUSTRIAL AREA INTO DARFCALL STREET, PROCEED AND TURN LEFT INTO EDWARD AVENUE, PROCEED AND TURN RIGHT INTO THE WESTONARIA EDWARD STREET TAXI RANK. DROP OFF AND LOAD.

RETURN THE SAM EROUTE

ALTERNATIVELY: FROM R28, DROP OFF AT REAKAGA ROAD, PROCEED AND TURN BACK INTO EDWARD STREET, PROCEED ON EDWARD AND DROP OFF ALONG THE ROAD, PROCEED UNTIL YOU EBTER THE WESTONARION EDWARD STREET TAXI RANK

- 7.1.1.1 BEKKERSDAL MAIN TAXI RANK KHOMO-EA-HLABA (Origin), CARLETONVILLE MAIN TAXI RANK (Destination) -GPWRDMGWTS0529(10001410000M10050393)FROM BEKKERSDAL TAXI RANK ON KHOMO-EA-HLABA STREET, LOAD, TURN LEFT INTO R28, PROCEED PAST SIMUNYE SETTLEMENT UNTIL FOURWAY STOP (JOHANNESBURG-POTCHEFSTROOM). TURN RIGHT INTO N12 WEST, PROCEED AND TURN RIGHT INTO R501, PROCEED TO COROBRICK, DROP OFF, PROCEED TO EAST-DRIEFONTEIN ROAD, DROP OFF, PROCEED TO WEST-DRIEFONTEIN ROAD, DROP OFF, PROCEED TO FOURWAY STOP, TURN RIGHT INTO AGNEW ROAD, PROCEED OVER RAILWAY LINE INTO AGATE STREET, PROCEED PASS ANNAN ROAD, THEN TURN INTO ONXY AVENUE, AND THEN TURN LEFT INTO CARLETONVILLE TAXI RANK, DROP OFF AND LOAD AND BACK THE SAME ROUTE
- 7.1.1.1 BEKKERSDAL MAIN TAXI RANK KHOMO-EA-HLABA (Origin), JOHANNESBURG WANDERES MAIN RANK (Destination) - GPWRDMGWTS0524(1000141001H600050394)FROM BEKKERSDAL TAXI RANK, LOAD, PROCEED INTO KHOMO-EA-HLABA STREET, PROCEED PASS BEKKERSDAL WEST CLINIC UNTIL STOP SIGN, TURN RIGHT INTO R28. AT THE FOUR-WAY STOP, TURN LEFT INTO N12, PROCEED PASS ZUURBEKOM GARAGE, DROP OFF AND PICK UP, PROCEED TO LENZ N12 ROBOT, DROP OFF ALONG THE ROAD, PROCEED PASS THE SOWETO TURN-OFF, PROCEED ON N12, TURN LEFT INTO M2 EAST AND THEN TURN INTO RISSIK STREET. TURN RIGHT INTO BREE STREET AND THEN TURN LEFT INTO WANDERERS STREET, PROCEED AND ENTER WANDERES TAXI RANK. DROP OFF AND LOAD AND BACK THE SAME ROUTE.
- 7.1.1.1 BEKKERSDAL MAIN TAXI RANK KHOMO-EA-HLABA (Origin), MACHAENENG TAXI RANK (Destination) -GPWRDMGWTS0547(1000141001H800050395)FROM BEKKERSDAL TAXI RANK, LOAD, TURN LEFT INTO KHOMO-EA-HLABA STREET, PROCEED AND TURN LEFT INTO R28 TO VEREENIGING, PROCEED AND PASS THE JHB-POTCH FOUR-WAY STOP. PROCEED ON R28 AND TURN LEFT INTO GOLDEN HIGHWAY, AND TURN RIGHT INTO EVATON. COLLECT HAWKERS FROM THE FOLLOWING ADDRESS – 293 AVENDAL RD, 276 BATES ROAD, 293 WEST ROAD, 380 AVONDAL ROAD, 277 AVONDAL RD BACK THE SAME ROUTE
- 7.1.1.1 WESTONARIA MAIN TAXI RANK (FORGES STREET) (Origin), RANDFONTEIN STATION MAIN TAXI RANK (Destination) - GPWRDMGWTS0501(1001GT1001G110050397)FROM WESTONARIA FORBES STREET MAIN TAXI RANK, LOAD, PROCEED INTO FORBES STREET, PROCEED INTO BOTHA STREET, PROCEED TO EDWARD STREET, PROCEED INTO R28, DROP-OFF AND LOAD NEXT TO SEGAETSHO ROAD, PROCEED TO NGQONYELA STREET, DROP -OFF AND PICK UP, PROCEED TO FOUR WAYS STOP, DROP OFF, PROCEED TO RANDFONTEIN MAIN REEF ROAD AND THEN TURN LEFT INTO TWEEDE STREET, TURN RIGHT INTO VILLAGE STREET, DROP OFF, PROCEED TO SUTHERLAND STREET, TURN RIGHT INTO RANDFONTEIN STATION MAIN TAXI RANK, DROP OFF AND LOAD. RETURN THE SAME ROUTE
- 7.1.1.1 WESTONARIA MAIN TAXI RANK (DAVIES STREET) (Origin), LEEUDOORN MINE TAXI RANK (Destination) -GPWRDMGWTS0512(1000VO1001GY00050399)FROM WESTONARIA DAVIES STREET MAIN RANK, LOAD, TURN LEFT INTO PRESIDENT STEIN STREET, PROCEED AND TURN RIGHT INTO VAN BIEBEEK STREET, TURN RIGHT INTO JAN BLIGNAUT ROAD, PROCEED AND JOIN N12 LEADING TO POTCEFSTROOM, THEN TURN LEFT INTO A PRIVATE ROAD, DROP OFF AND LOAD, PROCEED PASS GLENHARVIE, THEN TURN RIGHT INTO A PRIVATE ROAD LEADING TO LEEUDORN MINE TAXI RANK, DROP OFF AND LOAD AND RETURN THE SAME ROUTE
- 7.1.1.1 BEKKERSDAL MAIN TAXI RANK KHOMO-EA-HLABA (Origin), RANDFONTEIN STATION MAIN TAXI RANK (Destination) - GPWRDMGWTS0525(1000141001G110050398)FROM KHOMO-EA-HLABA STREET, LOAD, TURN RIGHT INTO R28 TO RANDFONTEIN, PROCEED TO PELZVALLEY ROAD, DROP OFF AND PICK UP ALONG THE ROAD, PROCEED TO SEGAETSHO ROAD, DROP OFF AND PICK UP, PROCEED TO NGQONYELA STREET, DROP OFF AND PICK UP, PROCEED TO FOUR WAY STOP, DROP OFF, PROCEED TO RANDFONTEIN MAIN REEF ROAD, TURN LEFT INTO TWEEDE STREET, AND TURN RIGHT INTO VILLAGE STREET, DROP OFF, PROCEED TO SUTHERLAND STREET, TURN LEFT AND ENTER RANDFONTEIN STATION MAIN TAXI RANK, DROP OFF AND LOAD AND RETURN SAME ROUTE.
- 7.1.1.2 WESTONARIA MAIN TAXI RANK (DAVIES STREET) (Origin), POORTJIE MAIN TAXI RANK (Destination) -GPWRDMGWTS0515(1000VO1001H000050400)FROM WESTONARIA DAVIES STREET RANK, LOAD, PROCEED INTO PRESIDENT STREET, PROCEED INTO NEPTUNUS STREET, THEN TURN RIGHT INTO R28, PROCEED PASS FOUR WAY STOP, ALONG R28 DROP OFF, PROCEED TO ENGEN GARAGE DROP OFF AND PICK UP, PROCEED TO JACHFONTEIN, DROP OFF AND PICK UP, PROCEED AND TURN LEFT INTO A ROAD LEADING TO POORTJIE MAIN RANK, DROP OFF AND LOAD AND RETURN THE SAME ROUTE
- 7.1.1.2 BEKKERSDAL MAIN TAXI RANK KHOMO-EA-HLABA (Origin), WESTERN AREAS MINE MAIN TAXI RANK (Destination) - GPWRDMGWTS0538(1000VO1001GV00050401)FROM BEKKERSDAL MAIN TAXI RANK, LOAD, TURN

LEFT INTO KHOMO-EA-HLABA STREET, TURN LEFT INTO R28, PROCEED PAST SIMUNYE SETTLEMENT, TURN LEFT INTO N12, THEN TURN RIGHT INTO PRIVATE ROAD LEADING TO WESTERN AREAS MINE TAXI RANK, DROP OFF AND LOAD. AND RETURN THE SAME ROUTE

- 7.1.1.2 WESTONARIA MAIN TAXI RANK (DAVIES STREET) (Origin), ELISBURG MINE TAXI RANK (Destination) -GPWRDMGWTS0509(1000VO1001GW00050402)FROM WESTONARIA DAVIES STREET RANK, LOAD, PROCEED INTO PRESIDENT STREET, PROCEED INTO VAN RIEBEECK STREET, PROCEED INTO NEPTUNUS STREET, THEN TURN RIGHT INTO R28, PROCEED PASS FOUR WAY STOP, DROP OFF AND PICK UP ALONG R28, PROCEED INTO R28 ROAD LEADING TO VEREENIGING, THEN TURN RIGHT INTO A PRIVATE ROAD PASSING HILLSHAVEN, DROP OFF AND PICK UP, THEN PROCEED INTO D1520 ROAD, TURN LEFT INTO A PRIVATE ROAD LEADING TO ELISBURG MINE TAXI RANK. DROP OFF AND LOAD AND RETURN THE SAME ROUTE.
- 7.1.1.2 WESTONARIA MAIN TAXI RANK (DAVIES STREET) (Origin), LENASIA & BARA STATION MAIN TAXI RANK (TRADE ROUTE MALL) (Destination) GPWRDMGWTS0522(1000VO1001H300050403)FROM WESTONARIA DAVIES STREET RANK, LOAD, PROCEED INTO PRESIDENT STREET, PROCEED INTO VAN RIEBEECK STREET, PROCEED INTO NEPUTUNUS STREET, TURN RIGHT INTO R28, THEN LEFT INTO N12, PROCEED TO ZUURBEKOM GARAGE, DROP OFF AND LOAD, PROCEED INTO R558, LEADING TO LENASIA, PROCEED OVER THE RAILWAY CROSSING, PROCEED TO TRADE ROUTE MALL MAIN RANK, DROP OFF BACK, RETURN BACK TO N12 LEADING TO JOHANNESBURG, THEN TURN LEFT INTO OLD POTCHEFSTROOM ROAD, PROCEED TO PROTEA GARDEN MALL, DROP OFF, PROCEED TO MOROKA POLICE STATION, DROP OFF ALONG THE ROAD, PROCEED TO PROTEA GARDEN MALL, DROP OFF ALONG THE ROAD , PROCEED TO BARAGWANATH TAXI RANK, DROP OFF AND LOAD. AND RETURN THE SAME ROUTE
- 7.1.1.2 WESTONARIA MAIN TAXI RANK (EDWARD STREET) (Origin), COOKE 3 MINE TAXI RANK (Destination) -GPWRDMGWTS0527(1001GU1001HB10050405)FROM WESTONARIA EDWARD STREET MAIN TAXI RANK, LOAD, TURN RIGHT FORBES STREET, PROCEED AND TURN LEFT INTO VAN REEBIEK STREET, TURN LEFT INTO NEPTUNUS STREET, TURN RIGHT INTO R28, TURN LEFT INTO N12, PROCEED PASS SIMUNYE EXT 4, TURN LEFT INTO COOK SECTION PRIVATE RD, PROCEED ACROSS RAILWAY LINE, PROCEED AND ENTER COOK 3 MINE TAXI RANK, DROP OFF AND LOAD. RETURN THE SAME ROUTE
- 7.1.1.2 WESTONARIA MAIN TAXI RANK (DAVIES STREET) (Origin), KLOOF MINE TAXI RANK (Destination) -GPWRDMGWTS0510(1000VO1001GX00050404)FROM WESTONARIA DAVIES STREET TAXI RANK, LOAD, TURN LEFT INTO PRESIDENT STYN STREET, TURN RIGHT INTO VAN RIEBEECK STREET, TURN RIGHT INTO JAN BLIGNAUT STREET, THEN TURN RIGHT INTO N12 LEADING TO POTCHEFSTROOM, THEN TURN LEFT INTO A PRIVATE ROAD, DROP OFF AND PICK UP, TURN LEFT INTO BURNSKLOOF DRIVE, DROP OFF NEXT TO TOTAL GARAGE, PROCEED AND TURN LEFT INTO WATERKLOOF STREET, PROCEED PASS FOURWAY STOP, TURN RIGHT INTO BLOMSKLOOF DRIVE, PROCEED AND DROP OFF AND PICK UP AT SPAR, PROCEED AND TURN RIGHT INTO BUILLIERSKLOOF STREET, DROP OFF, PROCEED AND TURN LEFT INTO PROTEA AVENUE, DROP OFF, TURN BACK AT PINE STREET AND RETURN ALONG PROTEA AVENUE, TURN LEFT INTO GLENHARVIE ROAD, PROCEED PASS KLOOF MINE MAIN OFFICES, PROCEED AND TURN LEFT NEXT TO THE KLOOF OLD POST OFFICES, PROCEED AND TURN RIGHT INTO THE MINE MAIN GATE, PROCEED INTO THE MINE TAXI RANK, DROP OFF AND LOAD.RETURN THE SAME ROUTE
- 7.1.1.2 WESTONARIA MAIN TAXI RANK (DAVIES STREET) (Origin), VENTERSPOST AND TOWNSHIP PICK UP POINT NEXT TO POST OFFICE (Destination) - GPWRDMGWTS0520(1001GU1001H100050406)FROM WESTONARIA FORBES RANK, LOAD, TURN LEFT INTO FORBES STREET, THEN LEFT INTO CONDRINGTON STREET, THEN RIGHT OVER THE RAILWAY CROSSING, PROCEED AND TURN LEFT INTO VANDERBIJL STREET, PROCEED STRAIGHT TO VENTERPOST MINE, DROP OFF AND LOAD, THEN PROCEED TO VENTERPOST TOWNSHIP, DROP OFF AND LOAD. AND RETURN THE SAME ROUTE.
- 7.1.1.2 WESTONARIA MAIN TAXI RANK (DAVIES STREET) (Origin), RANDFONTEIN STATION MAIN TAXI RANK (Destination) - GPWRDMGWTS0526(1001GT1001G110050407)FROM FORBES STREET TAXI RANK, LOAD, PROCEED INTO FORBES STREET, PROCEED INTO BOTHA STREET, PROCEED UP TO EDWARDS STREET, TURN RIGHT INTO R28, PROCEED TO PEZVALLEY ROAD, DROP OFF, PROCEED TO SEGAETSHO ROAD DROP OFF, PROCEED TO NGQONYELA STREET, DROP OFF, PROCEED TO FOUR-WAY STOP, DROP OFF, PROCEED TO MAIN REEF ROAD IN RANDFONTEIN, TURN LEFT INTO TWEEDE STREET, TURN RIGHT INTO VILLAGE STREET, DROP OFF, PROCEED TO SUTHERLAND STREET, TURN LEFT INTO RANDFONTEIN STATION TAXI RANK, DROP OFF AND LOAD AND RETURN THE SAME ROUTE.
- 7.1.1.2 BEKKERSDAL MAIN TAXI RANK KHOMO-EA-HLABA (Origin), LEEUDOORN MINE TAXI RANK (Destination) -

GPWRDMGWTS0511(1001H51001GY00051613)FROM BEKKERSDAL MAIN TAXI RANK, LOAD, TURN RIGHT INTO KHOMO-EA-HLABA STREET, PROCEED TO R28 ROAD, TURN LEFT INTO R28, THEN TURN RIGHT INTO N12, LEADING TO POTCHEFSTROOM, THEN TURN LEFT INTO A PRIVATE ROAD, DROP OFF AND LOAD, PROCEED PASS GLENHARVIE, THEN TURN RIGHT INTO A PRIVATE ROAD LEADING TO LEEUDORN MINE TAXI RANK DROP OFF AND LOAD AND RETURN THE SAME ROUTE.

- 7.1.1.2 WESTONARIA MAIN TAXI RANK (DAVIES STREET) (Origin), LIBANON MINE TAXI RANK (Destination) -GPWRDMGWTS0514(1000VO1001GZ00051614)FROM WESTONARIA DAVIES STREET TAXI RANK, LOAD, TURN LEFT INTO PRESIDENT STYN STREET, TURN RIGHT INTO BOTHA STREET WHICH JOINS BRIDGES STREET, THEN PROCEED STRAIGHT TO LIBANON MINE TAXI RANK. DROP OFF AND LOAD. AND RETURN THE SAME ROUTE
- 7.1.1.3 WESTONARIA MAIN TAXI RANK (DAVIES STREET) (Origin), CARLETONVILLE MAIN TAXI RANK (Destination) -GPWRDMGWTS0528(1000VO10000M10051617)FROM DAVIES STREET TAXI RANK, LOAD, PROCEED INTO ALLEN STREET, TURN RIGHT INTO BOTHA STREET, TURN LEFT INTO LIBANON GOLD MINE PRIVATE ROAD, THEN TURN RIGHT INTO N12 (JOHANNESBURG-POTCHEFSTROOM ROAD), THEN TURN RIGHT INTO R501, PROCEED PASS COROBRICK, DROP OFF, PROCEED TO EAST-DRIEFONTEIN ROAD, DROP OFF, PROCEED TO WEST-DRIEFONTEIN ROAD, DROP OFF, PROCEED TO FOUR WAY STOP, TURN INTO AGNEW STREET, PROCEED OVER RAILWAY LINE INTO AGATE STREET,PROCEED PASS ANNAN ROAD, THEN TURN INTO ONYX AVENUE, THEN TURN LEFT INTO CARLETONVILLE TAXI RANK, DROP OFF AND LOAD. AND BACK SAME ROUTE.
- 7.1.1.3 BEKKERSDAL MAIN TAXI RANK KHOMO-EA-HLABA (Origin), POORTJIE MAIN TAXI RANK (Destination) -GWRDMGWTS0539(1001H51001H000050377)FROM BEKKERSDAL KHOMO-EA-HLABA TAXI RANK, LOAD, TURN LEFT INTO KHOMO-EA-HLABA STREET, PROCEED AND TURN LEFT INTO R28, PROCEED PASS FOURWAY STOP (JHB-POTCH), PROCEED ON R28 AND ENTER POORTJIE MAIN TAXI RANK, DROP OFF AND LOAD AND BACK USING SAME ROUTE TO BEKKERSDAL VIA WESTONARIA
- 7.1.1.3 BEKKERSDAL MAIN TAXI RANK KHOMO-EA-HLABA (Origin), KLOOF MINE TAXI RANK (Destination) -GPWRDMGWTS0519(1001H51001GX00050378)FROM BEKKERSDAL MAIN RANK INTO KHOMO-EA-HLABA STREET, LOAD, TURN LEFT INTO R28, PROCEED PAST SIMUNYE SETTLEMENT INTO FOURWAY STOP, THEN TURN RIGHT INTO N12, PROCEED TILL PROTEA, DROP OFF AND LOAD ALONG THE ROAD, PROCEED TILL LIBANON PRIVATE ROAD, DROP OFF AND PICK UP ALONG THE ROAD, PROCEED AND TURN LEFT INTO GLENHARVIE PRIVATE ROAD, PROCEED AND TURN LEFT INTO BARNSKLOOF DRIVE, DROP OFF AND PICK UP NEXT TO TOTAL GARAGE, PROCEED AND DROP OFF ALONG THE ROAD TILL STOP SIGN, THEN TURN LEFT INTO WATERSKLOOF STREET, PROCEED PASSING FOUR-WAY STOP, TURN RIGHT INTO BLOMSKLOOF STREET, DROP OFF AND PICK UP AT SPAR, PROCEED AND TURN RIGHT INTO BLOMSKLOOF STREET, DROP OFF AND PICK UP AT SPAR, PROCEED AND TURN RIGHT INTO DEVILIERS KLOOF STREET, DROP OFF AND PICK UP TILL T-JUNCTION, TURN LEFT INTO PROTEA STREET, PROCEED AND DROP OFF/PICK UP TILL PINE STREET AND RETURN THE SAME ROUTE, TURN LEFT INTO GLENHARVIE/KLOOF PRIVATE ROAD, PROCEED PASS KLOOF MINE OFFICES, DROP OFF AND PICK UP ALONG THE ROAD, PROCEED TO THREE WAY STOP AND TURN LEFT INTO KLOOF MINE TAXI RANK, DROP OFF AND LOAD AND BACK THE SAME ROUTE.
- 7.1.1.3 BEKKERSDAL MAIN TAXI RANK KHOMO-EA-HLABA (Origin), LIBANON MINE TAXI RANK (Destination) -GPWRDMGWTS0513(1001H51001GZ00050376)FROM BEKEKRSDAL MAIN RANK, LOAD, TURN LEFT INTO KHOMO-EA-HLABA STREET, PROCEED TO R28 ROAD, TURN LEFT INTO R28, TURN RIGHT INTO VANDERBIJL STREET, TURN LEFT AND PROCEED OVER THE RAIL-WAY CROSSING, THEN TURN RIGHT AND LEFT THEN PROCEED STRAIGHT AND TURN RIGHT INTO BRIDGES STREET, PROCEED STRAIGHT TO LIBANON MINE TAXI RANK, DROP OFF AND LOAD RETURN USING SAME ROUTE BACK TO BEKKERSDAL
- 7.1.1.3 BEKKERSDAL MAIN TAXI RANK KHOMO-EA-HLABA (Origin), ELISBURG MINE TAXI RANK (Destination) -GPWRDMGWTS0518(1000141001GW00050379)FROM BEKKERSDAL MAIN RANK INTO KHOMO-EA-HLABA STREET, LOAD; PROCEED TO R28 ROAD, TURN LEFT INTO R28, THEN PROCEED STRAIGHT AND CROSS THE FOUR WAY STOP, DROP OFF AND PICK UP, THEN TURN RIGHT INTO A ROAD WHICH PASSES HILLSHAVEN, THEN TURN LEFT INTO A ROAD LEADING TOWARD THE MINE AND TURN LEFT INTO A PRIVATE MINE ROAD LEADING TO ELISBURG MINE RANK AND RETURN THE SAME ROUTE

1) AOGPGP0110138 2) G D LUMBELA 6208055055183 3 3) 168 KHOMOEAHLABA STREET, BEKKERSDAL, WESTONARIA, 1780 GREATER WESTONARIA TRANSPORT SERVICES

5) 1 x 14 (Seating)

4) not available New OL

6)

Gazette Number: WR30 (18 Apr 2012)

7.1.) Proposed List of Routes

- 7.1.1.) Minibus taxi-type service
- 7.1.1.1. BEKKERSDAL MAIN TAXI RANK KHOMO-EA-HLABA (Origin), POORTJIE MAIN TAXI RANK (Destination) -GWRDMGWTS0539(1001H51001H000050377)FROM BEKKERSDAL KHOMO-EA-HLABA TAXI RANK, LOAD, TURN LEFT INTO KHOMO-EA-HLABA STREET, PROCEED AND TURN LEFT INTO R28, PROCEED PASS FOURWAY STOP (JHB-POTCH), PROCEED ON R28 AND ENTER POORTJIE MAIN TAXI RANK, DROP OFF AND LOAD AND BACK USING SAME ROUTE TO BEKKERSDAL VIA WESTONARIA
- 7.1.1.2. BEKKERSDAL MAIN TAXI RANK KHOMO-EA-HLABA (Origin), KLOOF MINE TAXI RANK (Destination) -GPWRDMGWTS0519(1001H51001GX00050378)FROM BEKKERSDAL MAIN RANK INTO KHOMO-EA-HLABA STREET, LOAD, TURN LEFT INTO R28, PROCEED PAST SIMUNYE SETTLEMENT INTO FOURWAY STOP, THEN TURN RIGHT INTO N12, PROCEED TILL PROTEA, DROP OFF AND LOAD ALONG THE ROAD, PROCEED TILL LIBANON PRIVATE ROAD, DROP OFF AND PICK UP ALONG THE ROAD, PROCEED AND TURN LEFT INTO GLENHARVIE PRIVATE ROAD, PROCEED AND TURN LEFT INTO BARNSKLOOF DRIVE, DROP OFF AND PICK UP NEXT TO TOTAL GARAGE, PROCEED AND DROP OFF ALONG THE ROAD TILL STOP SIGN, THEN TURN LEFT INTO WATERSKLOOF STREET, PROCEED PASSING FOUR-WAY STOP, TURN RIGHT INTO BLOMSKLOOF STREET, DROP OFF AND PICK UP AT SPAR, PROCEED AND TURN RIGHT INTO DEVILLIERS KLOOF STREET, DROP OFF AND PICK UP AT SPAR, PROCEED AND TURN LEFT INTO DEVILLIERS KLOOF STREET, DROP OFF AND PICK UP AT SPAR, PROCEED AND TURN RIGHT INTO DEVILLIERS KLOOF STREET, DROP OFF AND PICK UP AT SPAR, PROCEED AND TURN RIGHT INTO DEVILLIERS KLOOF STREET, DROP OFF AND PICK UP AT SPAR, PROCEED AND TURN RIGHT INTO DEVILLIERS KLOOF STREET, DROP OFF AND PICK UP AT SPAR, PROCEED AND TURN RIGHT INTO DEVILLIERS KLOOF STREET, DROP OFF AND PICK UP AT SPAR, PROCEED AND TURN RIGHT INTO DEVILLIERS KLOOF STREET, DROP OFF AND PICK UP TILL T-JUNCTION, TURN LEFT INTO PROTEA STREET, PROCEED AND DROP OFF/PICK UP TILL PINE STREET AND RETURN THE SAME ROUTE, TURN LEFT INTO GLENHARVIE/KLOOF PRIVATE ROAD, PROCEED PASS KLOOF MINE OFFICES, DROP OFF AND PICK UP ALONG THE ROAD, PROCEED TO THREE WAY STOP AND TURN LEFT INTO KLOOF MINE TAXI RANK, DROP OFF AND LOAD AND BACK THE SAME ROUTE.
- 7.1.1.3. WESTONARIA MAIN TAXI RANK (DAVIES STREET) (Origin), CARLETONVILLE MAIN TAXI RANK (Destination) -GPWRDMGWTS0528(1000VO10000M10051617)FROM DAVIES STREET TAXI RANK, LOAD, PROCEED INTO ALLEN STREET, TURN RIGHT INTO BOTHA STREET, TURN LEFT INTO LIBANON GOLD MINE PRIVATE ROAD, THEN TURN RIGHT INTO N12 (JOHANNESBURG-POTCHEFSTROOM ROAD), THEN TURN RIGHT INTO R501, PROCEED PASS COROBRICK, DROP OFF, PROCEED TO EAST-DRIEFONTEIN ROAD, DROP OFF, PROCEED TO WEST-DRIEFONTEIN ROAD, DROP OFF, PROCEED TO FOUR WAY STOP, TURN INTO AGNEW STREET, PROCEED OVER RAILWAY LINE INTO AGATE STREET, PROCEED PASS ANNAN ROAD, THEN TURN INTO ONYX AVENUE, THEN TURN LEFT INTO CARLETONVILLE TAXI RANK, DROP OFF AND LOAD. AND BACK SAME ROUTE.
- 7.1.1.4. BEKKERSDAL MAIN TAXI RANK KHOMO-EA-HLABA (Origin), LEEUDOORN MINE TAXI RANK (Destination) -GPWRDMGWTS0511(1001H51001GY00051613)FROM BEKKERSDAL MAIN TAXI RANK, LOAD, TURN RIGHT INTO KHOMO-EA-HLABA STREET, PROCEED TO R28 ROAD, TURN LEFT INTO R28, THEN TURN RIGHT INTO N12, LEADING TO POTCHEFSTROOM, THEN TURN LEFT INTO A PRIVATE ROAD, DROP OFF AND LOAD, PROCEED PASS GLENHARVIE, THEN TURN RIGHT INTO A PRIVATE ROAD LEADING TO LEEUDORN MINE TAXI RANK DROP OFF AND LOAD AND RETURN THE SAME ROUTE.
- 7.1.1.5. WESTONARIA MAIN TAXI RANK (DAVIES STREET) (Origin), LIBANON MINE TAXI RANK (Destination) -GPWRDMGWTS0514(1000VO1001GZ00051614)FROM WESTONARIA DAVIES STREET TAXI RANK, LOAD, TURN LEFT INTO PRESIDENT STYN STREET, TURN RIGHT INTO BOTHA STREET WHICH JOINS BRIDGES STREET, THEN PROCEED STRAIGHT TO LIBANON MINE TAXI RANK. DROP OFF AND LOAD. AND RETURN THE SAME ROUTE
- 7.1.1.6. WESTONARIA MAIN TAXI RANK (DAVIES STREET) (Origin), VENTERSPOST AND TOWNSHIP PICK UP POINT NEXT TO POST OFFICE (Destination) - GPWRDMGWTS0520(1001GU1001H100050406)FROM WESTONARIA FORBES RANK, LOAD, TURN LEFT INTO FORBES STREET, THEN LEFT INTO CONDRINGTON STREET, THEN RIGHT OVER THE RAILWAY CROSSING, PROCEED AND TURN LEFT INTO VANDERBIJL STREET, PROCEED STRAIGHT TO VENTERPOST MINE, DROP OFF AND LOAD, THEN PROCEED TO VENTERPOST TOWNSHIP, DROP OFF AND LOAD. AND RETURN THE SAME ROUTE.
- 7.1.1.7. WESTONARIA MAIN TAXI RANK (DAVIES STREET) (Origin), RANDFONTEIN STATION MAIN TAXI RANK (Destination) - GPWRDMGWTS0526(1001GT1001G110050407)FROM FORBES STREET TAXI RANK, LOAD, PROCEED INTO FORBES STREET, PROCEED INTO BOTHA STREET, PROCEED UP TO EDWARDS STREET, TURN RIGHT INTO R28, PROCEED TO PEZVALLEY ROAD, DROP OFF, PROCEED TO SEGAETSHO ROAD DROP OFF, PROCEED TO NGQONYELA STREET, DROP OFF, PROCEED TO FOUR-WAY STOP, DROP OFF, PROCEED TO MAIN REEF ROAD IN RANDFONTEIN, TURN LEFT INTO TWEEDE STREET, TURN RIGHT INTO VILLAGE STREET, DROP OFF, PROCEED TO SUTHERLAND STREET, TURN LEFT INTO RANDFONTEIN STATION TAXI RANK, DROP OFF AND LOAD AND RETURN THE SAME ROUTE.

- 7.1.1.8. WESTONARIA MAIN TAXI RANK (DAVIES STREET) (Origin), KLOOF MINE TAXI RANK (Destination) -GPWRDMGWTS0510(1000VO1001GX00050404)FROM WESTONARIA DAVIES STREET TAXI RANK, LOAD, TURN LEFT INTO PRESIDENT STYN STREET, TURN RIGHT INTO VAN RIEBEECK STREET, TURN RIGHT INTO JAN BLIGNAUT STREET, THEN TURN RIGHT INTO N12 LEADING TO POTCHEFSTROOM, THEN TURN LEFT INTO A PRIVATE ROAD, DROP OFF AND PICK UP, TURN LEFT INTO BURNSKLOOF DRIVE, DROP OFF NEXT TO TOTAL GARAGE, PROCEED AND TURN LEFT INTO WATERKLOOF STREET, PROCEED PASS FOURWAY STOP, TURN RIGHT INTO BLOMSKLOOF DRIVE, PROCEED AND DROP OFF AND PICK UP AT SPAR, PROCEED AND TURN RIGHT INTO DE VILLIERSKLOOF STREET, DROP OFF, PROCEED AND TURN LEFT INTO PROTEA AVENUE, DROP OFF, TURN BACK AT PINE STREET AND RETURN ALONG PROTEA AVENUE, TURN LEFT INTO GLENHARVIE ROAD, PROCEED PASS KLOOF MINE MAIN OFFICES, PROCEED AND TURN LEFT NEXT TO THE KLOOF OLD POST OFFICES, PROCEED AND TURN RIGHT INTO THE MINE MAIN GATE, PROCEED INTO THE MINE TAXI RANK, DROP OFF AND LOAD RETURN THE SAME ROUTE
- 7.1.1.9. WESTONARIA MAIN TAXI RANK (EDWARD STREET) (Origin), COOKE 3 MINE TAXI RANK (Destination) -GPWRDMGWTS0527(1001GU1001HB10050405)FROM WESTONARIA EDWARD STREET MAIN TAXI RANK, LOAD, TURN RIGHT FORBES STREET, PROCEED AND TURN LEFT INTO VAN REEBIEK STREET, TURN LEFT INTO NEPTUNUS STREET, TURN RIGHT INTO R28, TURN LEFT INTO N12, PROCEED PASS SIMUNYE EXT 4, TURN LEFT INTO COOK SECTION PRIVATE RD, PROCEED ACROSS RAILWAY LINE, PROCEED AND ENTER COOK 3 MINE TAXI RANK, DROP OFF AND LOAD. **RETURN THE SAME ROUTE**
- 7.1.1.1 WESTONARIA MAIN TAXI RANK (DAVIES STREET) (Origin), ELISBURG MINE TAXI RANK (Destination) -GPWRDMGWTS0509(1000VO1001GW00050402)FROM WESTONARIA DAVIES STREET RANK, LOAD, PROCEED INTO PRESIDENT STREET, PROCEED INTO VAN RIEBEECK STREET, PROCEED INTO NEPTUNUS STREET, THEN TURN RIGHT INTO R28, PROCEED PASS FOUR WAY STOP, DROP OFF AND PICK UP ALONG R28, PROCEED INTO R28 ROAD LEADING TO VEREENIGING, THEN TURN RIGHT INTO A PRIVATE ROAD PASSING HILLSHAVEN, DROP OFF AND PICK UP, THEN PROCEED INTO D1520 ROAD, TURN LEFT INTO A PRIVATE ROAD LEADING TO ELISBURG MINE TAXI RANK. DROP OFF AND LOAD AND RETURN THE SAME ROUTE.
- 7.1.1.1 WESTONARIA MAIN TAXI RANK (DAVIES STREET) (Origin), LENASIA & BARA STATION MAIN TAXI RANK (TRADE ROUTE MALL) (Destination) - GPWRDMGWTS0522(1000VO1001H300050403)FROM WESTONARIA DAVIES STREET RANK, LOAD, PRÓCEED INTO PRESIDENT STREET, PROCEED INTO VAN RIEBEECK STREET, PROCEED INTO NEPUTUNUS STREET, TURN RIGHT INTO R28, THEN LEFT INTO N12, PROCEED TO ZUURBEKOM GARAGE, DROP OFF AND LOAD, PROCEED INTO R558, LEADING TO LENASIA, PROCEED OVER THE RAILWAY CROSSING, PROCEED TO TRADE ROUTE MALL MAIN RANK, DROP OFF BACK, RETURN BACK. TO N12 LEADING TO JOHANNESBURG, THEN TURN LEFT INTO OLD POTCHEFSTROOM ROAD, PROCEED TO PROTEA GARDEN MALL, DROP OFF, PROCEED TO MOROKA POLICE STATION, DROP OFF ALONG THE ROAD, PROCEED TO PIMVILLE, DROP OFF ALONG THE ROAD, PROCEED TO BARAGWANATH TAXI RANK, DROP OFF AND LOAD

AND RETURN THE SAME ROUTE

- 7.1.1.1 WESTONARIA MAIN TAXI RANK (DAVIES STREET) (Origin), POORTJIE MAIN TAXI RANK (Destination) -GPWRDMGWTS0515(1000VO1001H000050400)FROM WESTONARIA DAVIES STREET RANK, LOAD, PROCEED INTO PRESIDENT STREET, PROCEED INTO NEPTUNUS STREET, THEN TURN RIGHT INTO R28, PROCEED PASS FOUR WAY STOP, ALONG R28 DROP OFF, PROCEED TO ENGEN GARAGE DROP OFF AND PICK UP, PROCEED TO JACHFONTEIN, DROP OFF AND PICK UP, PROCEED AND TURN LEFT INTO A ROAD LEADING TO POORTJIE MAIN RANK, DROP OFF AND LOAD AND RETURN THE SAME ROUTE
- 7.1.1.1 BEKKERSDAL MAIN TAXI RANK KHOMO-EA-HLABA (Origin), WESTERN AREAS MINE MAIN TAXI RANK (Destination) GPWRDMGWTS0538(1000VO1001GV00050401)FROM BEKKERSDAL MAIN TAXI RANK, LOAD, TURN LEFT INTO KHOMO-EA-HLABA STREET, TURN LEFT INTO R28, PROCEED PAST SIMUNYE SETTLEMENT, TURN LEFT INTO N12, THEN TURN RIGHT INTO PRIVATE ROAD LEADING TO WESTERN AREAS MINE TAXI RANK. DROP OFF AND LOAD AND RETURN THE SAME ROUTE
- 7.1.1.1 BEKKERSDAL MAIN TAXI RANK KHOMO-EA-HLABA (Origin), RANDFONTEIN STATION MAIN TAXI RANK (Destination) - GPWRDMGWTS0525(1000141001G110050398)FROM KHOMO-EA-HLABA STREET, LOAD, TURN RIGHT INTÓ R28 TO RANDFONTEIN, PROCEED TO PELZVÁLLEY ROAD, DROP OFF AND PICK UP ALONG THE ROAD, PROCEED TO SEGAETSHO ROAD, DROP OFF AND PICK UP, PROCEED TO NGOONYELA STREET, DROP OFF AND PICK UP, PROCEED TO FOUR WAY STOP, DROP OFF, PROCEED TO RANDFONTEIN MAIN REEF ROAD, TURN LEFT INTO TWEEDE STREET, AND TURN RIGHT INTO VILLAGE STREET, DROP OFF, PROCEED TO SUTHERLAND STREET, TURN LEFT AND ENTER RANDFONTEIN STATION MAIN TAXI RANK, DROP OFF AND LOAD AND RETURN SAME ROUTE.

- 7.1.1.1 WESTONARIA MAIN TAXI RANK (DAVIES STREET) (Origin), LEEUDOORN MINE TAXI RANK (Destination) -GPWRDMGWTS0512(1000VO1001GY00050399)FROM WESTONARIA DAVIES STREET MAIN RANK, LOAD, TURN LEFT INTO PRESIDENT STEIN STREET, PROCEED AND TURN RIGHT INTO VAN BIEBEEK STREET, TURN RIGHT INTO JAN BLIGNAUT ROAD, PROCEED AND JOIN N12 LEADING TO POTCEFSTROOM, THEN TURN LEFT INTO A PRIVATE ROAD, DROP OFF AND LOAD, PROCEED PASS GLENHARVIE, THEN TURN RIGHT INTO A PRIVATE ROAD LEADING TO LEEUDORN MINE TAXI RANK, DROP OFF AND LOAD AND RETURN THE SAME ROUTE
- 7.1.1.1 BEKKERSDAL MAIN TAXI RANK KHOMO-EA-HLABA (Origin), MACHAENENG TAXI RANK (Destination) -GPWRDMGWTS0547(1000141001H800050395)FROM BEKKERSDAL TAXI RANK, LOAD, TURN LEFT INTO KHOMO-EA-HLABA STREET, PROCEED AND TURN LEFT INTO R28 TO VEREENIGING, PROCEED AND PASS THE JHB-POTCH FOUR-WAY STOP. PROCEED ON R28 AND TURN LEFT INTO GOLDEN HIGHWAY, AND TURN RIGHT INTO EVATON. COLLECT HAWKERS FROM THE FOLLOWING ADDRESS – 293 AVENDAL RD, 276 BATES ROAD, 293 WEST ROAD, 380 AVONDAL ROAD, 277 AVONDAL RD BACK THE SAME ROUTE
- 7.1.1.1 WESTONARIA MAIN TAXI RANK (FORGES STREET) (Origin), RANDFONTEIN STATION MAIN TAXI RANK (Destination) - GPWRDMGWTS0501(1001GT1001G110050397)FROM WESTONARIA FORBES STREET MAIN TAXI RANK, LOAD, PROCEED INTO FORBES STREET, PROCEED INTO BOTHA STREET, PROCEED TO EDWARD STREET, PROCEED INTO R28, DROP-OFF AND LOAD NEXT TO SEGAETSHO ROAD, PROCEED TO NGQONYELA STREET, DROP -OFF AND PICK UP, PROCEED TO FOUR WAYS STOP, DROP OFF, PROCEED TO RANDFONTEIN MAIN REEF ROAD AND THEN TURN LEFT INTO TWEEDE STREET, TURN RIGHT INTO VILLAGE STREET, DROP OFF, PROCEED TO SUTHERLAND STREET, TURN RIGHT INTO RANDFONTEIN STATION MAIN TAXI RANK, DROP OFF AND LOAD. RETURN THE SAME ROUTE
- 7.1.1.1 BEKKERSDAL MAIN TAXI RANK KHOMO-EA-HLABA (Origin), CARLETONVILLE MAIN TAXI RANK (Destination) -GPWRDMGWTS0529(10001410000M10050393)FROM BEKKERSDAL TAXI RANK ON KHOMO-EA-HLABA STREET, LOAD, TURN LEFT INTO R28, PROCEED PAST SIMUNYE SETTLEMENT UNTIL FOURWAY STOP (JOHANNESBURG-POTCHEFSTROOM). TURN RIGHT INTO N12 WEST, PROCEED AND TURN RIGHT INTO R501, PROCEED TO COROBRICK, DROP OFF, PROCEED TO EAST-DRIEFONTEIN ROAD, DROP OFF, PROCEED TO WEST-DRIEFONTEIN ROAD, DROP OFF, PROCEED TO FOURWAY STOP, TURN RIGHT INTO AGNEW ROAD, PROCEED OVER RAILWAY LINE INTO AGATE STREET, PROCEED PASS ANNAN ROAD, THEN TURN INTO ONXY AVENUE, AND THEN TURN LEFT INTO CARLETONVILLE TAXI RANK, DROP OFF AND LOAD AND BACK THE SAME ROUTE
- 7.1.1.1 BEKKERSDAL MAIN TAXI RANK KHOMO-EA-HLABA (Origin), JOHANNESBURG WANDERES MAIN RANK (Destination) - GPWRDMGWTS0524(1000141001H600050394)FROM BEKKERSDAL TAXI RANK, LOAD, PROCEED INTO KHOMO-EA-HLABA STREET, PROCEED PASS BEKKERSDAL WEST CLINIC UNTIL STOP SIGN, TURN RIGHT INTO R28. AT THE FOUR-WAY STOP, TURN LEFT INTO N12, PROCEED PASS ZUURBEKOM GARAGE, DROP OFF AND PICK UP, PROCEED TO LENZ N12 ROBOT, DROP OFF ALONG THE ROAD, PROCEED PASS THE SOWETO TURN-OFF, PROCEED ON N12, TURN LEFT INTO M2 EAST AND THEN TURN INTO RISSIK STREET. TURN RIGHT INTO BREE STREET AND THEN TURN LEFT INTO WANDERERS STREET, PROCEED AND ENTER WANDERES TAXI RANK. DROP OFF AND LOAD AND BACK THE SAME ROUTE.
- 7.1.1.2 BEKKERSDAL MAIN TAXI RANK KHOMO-EA-HLABA (Origin), WESTERN AREAS MINE MAIN TAXI RANK (Destination) - GPWRDMGWTS0517(1000141001GV00050391)FROM BEKKERSDAL MAIN RANK KHOMO-EA-HLABA STREET, LOAD,TURN LEFT INTO R28 PROCEED, PROCEED PAST SIMUNYE SETTLEMENT, PROCEED TO FOUR WAY STOP, DROP OFF AND LOAD THEN TURN LEFT INTO N12, THEN TURN RIGHT INTO A PRIVATE ROAD LEADING STRAIGHT TO WESTERN AREAS MINE TAXI RANK, DROP OFF AND LOAD AND RETURN THE SAME ROUTE
- 7.1.1.2 BEKKERSDAL MAIN TAXI RANK KHOMO-EA-HLABA (Origin), WESTONARIA MAIN TAXI RANK (EDWARD STREET) (Destination) - GPWRDMGWTS0505(1000141001GU00050392)FROM BEKKERSDAL MAIN TAXI RANK, LOAD, TURN RIGHT INTO KHOMO-EA-HLABA STREET, PROCEED AND TURN LEFT INTO R28, PROCEED AND TURN RIGHT INTO VAN DER BEIJL STREET. DROP OFF AND PICK UP, PROCEED TO GRINAKER, DROP OFF AND PICK UP, THEN TURN LEFT TO RAILWAY CROSSING, THEN TURN RIGHT INTO INDUSTRIAL AREA INTO DARFCALL STREET, PROCEED AND TURN LEFT INTO EDWARD AVENUE, PROCEED AND TURN RIGHT INTO THE WESTONARIA EDWARD STREET TAXI RANK. DROP OFF AND LOAD.

RETURN THE SAM EROUTE

ALTERNATIVELY: FROM R28, DROP OFF AT REAKAGA ROAD, PROCEED AND TURN BACK INTO EDWARD STREET, PROCEED ON EDWARD AND DROP OFF ALONG THE ROAD, PROCEED UNTIL YOU EBTER THE WESTONARION EDWARD STREET TAXI RANK

- 7.1.1.2 BEKKERSDAL MAIN TAXI RANK KHOMO-EA-HLABA (Origin), COOKE 1, 2,3 & DOORNKOP MINE TAXI RANK (Destination) - GPWRDMGWTS0530(1000141001HA10050389)FROM BEKKERSDAL MAIN RANK, LOAD, TURN LEFT INTO KHOMO-EA-HLABA STREET, TURN LEFT INTO PANYA-PANYA STREET, THEN PROCEED TOWARDS THE NORTH-WEST, EXIT INTO THE ROAD BETWEEN R28 & R559, THEN TURN RIGHT INTO COOKE 2 MINE RANK, DROP OFF AND LOAD, PROCEED TO COOKE 3 MINE RANK, DROP OFF AND LOAD,PROCEED TO COOKE 1 MINE RANK, DROP OFF AND LOAD, RETURN BACK TO R559, PROCEED AND TURN LEFT INTO R558, PROCEED AND RETURN THE SAME ROUTE TO BEKKERSDAL
- 7.1.1.2 BEKKERSDAL MAIN TAXI RANK KHOMO-EA-HLABA (Origin), LENASIA & BARA MAIN TAXI RANK (STATRADE ROUTE MALL) (Destination) - GPWRDMGWTS0521(1000141001H200050390)FROM BEKKERSDAL MAIN RANK, RIGHT INTO KHOMO-EA-HLABA STREET, LOAD, THEN TURN LEFT INTO R28, THEN TURN LEFT INTO N12 LEADING TO JOHANNESBURG, THEN TURN RIGHT INTO R558 LEADING TO LENASIA, THEN TURN LEFT AND PROCEED OVER THE RAILWAY CROSSING, PROCEED TO MAIN RANK TRADE ROUTE MALL, DROP OFF, THEN BACK TO N12 LEADING TO JOHANNESBURG, THEN TURN LEFT INTO OLD POTCHEFSTROOM ROAD, STRAIGHT, PASS PROTEA GARDENS MALL, DROP OFF, PROCEED TO MOROKA POLICE STATION, DROP OFF ALONG THE ROAD, PROCEED TO PIMVILLE, DROP OFF, PROCEED TO BARAGWANATH TAXI RANK, DROP OFF AND LOAD AND RETURN THE SAME ROUTE.
- 7.1.1.2 BEKKERSDAL MAIN TAXI RANK KHOMO-EA-HLABA (Origin), CARLETONVILLE MAIN TAXI RANK (Destination) -GPWRDMGWTS0535(10001410000M10050385)FROM BEKKERSDAL MAIN RANK, LOAD, TURN LEFT INTO KHOMO-EA-HLABA STREET, PROCEED AND TURN LEFT INTO R28, PROCEED TILL FOUR-WAY STOP (JHB-POTCH), TURN RIGHT INTO N12 WEST, PROCEED AND TURN RIGHT INTO R501, PROCEED UNTIL FOUR-WAY STOP, TURN RIGHT INTO ADNEW STREET, PROCEED OVER RAILWAY LINE INTO AGATE STREET, PROCEED ACROSS ANNAN ROAD, PROCEED INTO ONXY AVENUE, THEN TURN LEFT INTO CARLETONVILLE TAXI RANK, DROP OFF AND LOAD AND BACK THE SAME ROUTE
- 7.1.1.2 BEKKERSDAL MAIN TAXI RANK KHOMO-EA-HLABA (Origin), ELISBURG MINE TAXI RANK (Destination) -GPWRDMGWTS0537(1000141001GW00050386)FROM BEKKERSDAL MAIN RANK, LOAD, TURN LEFT INTO KHOMO-EA-HLABA STREET, PROCEED AND TURN LEFT INTO R28,TURN RIGHT INTO N12, PROCEED STRAIGHT UNTIL TURNING RIGHT INTO ROAD PASSING HILLSHAVEN, TURN LEFT INTO ROAD LEADING TO ELISBURG MINE TAXI RANK, DROP OFF AND LOAD AND RETURN BACK TO BEKKERSDAL PASS WESTONARIA
- 7.1.1.2 BEKKERSDAL MAIN TAXI RANK KHOMO-EA-HLABA (Origin), VENTERSPOST AND TOWNSHIP PICK UP POINT NEXT TO POST OFFICE (Destination) - GPWRDMGWTS0532(1000141001H100050387)FROM BEKKERSDAL MAIN RANK, LOAD, TURN LEFT INTO KHOMO-EA-HLABA STREET, PROCEED STRAIGHT AND PASS THE R28, TURN RIGHT INTO A ROAD LEADING TO VENTERSPOST, PROCEED AND DROP OFF AT STOP SIGN, TURN RIGHT INTO VENTERSPOST PRIVATE ROAD, PROCEED AND ENTER VENTERSPOST TOWNSHIP TEMPORARY TAXI RANK NEXT TO POST OFFICE, DROP OFF AND LOAD. RETURN BACK THE SAME ROUTE
- 7.1.1.2 BEKKERSDAL MAIN TAXI RANK KHOMO-EA-HLABA (Origin), LERATON HOSPITAL TAXI RANK (Destination) -GPWRDMGWTS0531(1000141001H910050388)FROM BEKKERSDAL MAIN RANK, LOAD, TURN LEFT INTO KHOMO-EA-HLABA STREET, TURN LEFT INTO PANYA-PANYA STREET, PROCEED TO THE NORTH WEST EXIT, TURN RIGHT INTO THE ROAD BETWEEN R28 & R558, THEN STRAIGHT AND TURN LEFT INTO R559. THEN STRAIGHT AND PASS A FOURWAY STOP, AND LEFT INTO LERATONG HOSPITAL MAIN TAXI RANK, DROP OFF AND LOAD. AND RETURN SAME ROUTE
- 7.1.1.2 BEKKERSDAL MAIN TAXI RANK KHOMO-EA-HLABA (Origin), LIBANON MINE TAXI RANK (Destination) -GPWRDMGWTS0534(1000141001GZ00050383)FROM BEKEKRSDAL MAIN RANK, LOAD, TURN LEFT INTO KHOMO-EA-HLABA STREET, PROCEED AND TURN LEFT INTO R28, TURN RIGHT INTO VANDERBIJL STREET, TURN LEFT AND PROCEED OVER RAILWAY LINE, TURN RIGHT INTO BRIDGES STREET, THEN PROCEED STRAIGHT TO LIBANON MINE TAXI RANK, DROP OFF AND LOAD RETURN USING SAME ROUTE BACK TO BEKKERSDAL
- 7.1.1.2 BEKKERSDAL MAIN TAXI RANK KHOMO-EA-HLABA (Origin), KLOOF MINE TAXI RANK (Destination) -GWRDMGWTS0536(1000141001GX00050384)FROM BEKKERSDAL MAIN RANK, LOAD, TURN LEFT INTO KHOMO-EA-HLABA STREET, PROCEED AND TURN LEFT INTO R28, TURN RIGHT INTO N12, THEN TURN LEFT INTO ROAD PASSING GLENHARVIE, THEN TURN LEFT INTO PRIVATE ROAD LEADING STRAIGHT TO KLOOF MINE TAXI RANK, DROP OFF AND LOAD AND RETURN BACK SAME ROUTE

- 7.1.1.3 BEKKERSDAL MAIN TAXI RANK KHOMO-EA-HLABA (Origin), LIBANON MINE TAXI RANK (Destination) -GPWRDMGWTS0513(1001H51001GZ00050376)FROM BEKEKRSDAL MAIN RANK, LOAD, TURN LEFT INTO KHOMO-EA-HLABA STREET, PROCEED TO R28 ROAD, TURN LEFT INTO R28, TURN RIGHT INTO VANDERBIJL STREET, TURN LEFT AND PROCEED OVER THE RAIL-WAY CROSSING, THEN TURN RIGHT AND LEFT THEN PROCEED STRAIGHT AND TURN RIGHT INTO BRIDGES STREET, PROCEED STRAIGHT TO LIBANON MINE TAXI RANK, DROP OFF AND LOAD RETURN USING SAME ROUTE BACK TO BEKKERSDAL
- 7.1.1.3 WESTONARIA MAIN TAXI RANK (DAVIES STREET) (Origin), WESTERN AREAS MINE MAIN TAXI RANK (Destination) - GPWRDMGWTS0508(1000141001GV00050381)FROM WESTONARIA DAVIES STREET RANK, LOAD, PROCEED INTO PRESIDENT STREET, PROCEED INTO VAN RIEBECK STREET, PROCEED INTO NEPTUNUS STREET, THEN TURN RIGHT INTO R28, PROCEED AND TURN LEFT INTO N12, THEN TURN RIGHT INTO A PRIVATE ROAD LEADING STRAIGHT TO WESTERN AREAS MINE TAXI RANK, DROP OFF AND LOAD AND RETURN THE SAME ROUTE.
- 7.1.1.3 BEKKERSDAL MAIN TAXI RANK KHOMO-EA-HLABA (Origin), LEEUDOORN MINE TAXI RANK (Destination) -GPWRDMGWTS0533(1000141001GY00050382)FROM BEKKERSDAL MAIN RANK, LOAD, TURN LEFT INTO KHOMO-EA-HLABA STREET, PROCEED AND TURN LEFT INTO R28, THEN TURN RIGHT INTO N12, TURN LEFT INTO PRIVATE ROAD PASSING GLENHARVIE, THEN TURN RIGHT INTO LEEUDORN MINE TAXI RANK, DROP OFF AND LOAD. AND RETURN SAME ROUTE
- 7.1.1.3 BEKKERSDAL MAIN TAXI RANK KHOMO-EA-HLABA (Origin), ELISBURG MINE TAXI RANK (Destination) -GPWRDMGWTS0518(1000141001GW00050379)FROM BEKKERSDAL MAIN RANK INTO KHOMO-EA-HLABA STREET, LOAD; PROCEED TO R28 ROAD, TURN LEFT INTO R28, THEN PROCEED STRAIGHT AND CROSS THE FOUR WAY STOP, DROP OFF AND PICK UP, THEN TURN RIGHT INTO A ROAD WHICH PASSES HILLSHAVEN, THEN TURN LEFT INTO A ROAD LEADING TOWARD THE MINE AND TURN LEFT INTO A PRIVATE MINE ROAD LEADING TO ELISBURG MINE RANK AND RETURN THE SAME ROUTE
- 7.1.1.3 BEKKERSDAL MAIN TAXI RANK KHOMO-EA-HLABA (Origin), POORTJIE MAIN TAXI RANK (Destination) -GPWRDMGWTS0516(1000141001H000050380)FROM BEKKERSDAL MAIN RANK KHOMO-EA-HLABA STREET, LOAD, TURN LEFT INTO R28, PROCEED PAST SIMUNYE SETTLEMENT, PROCEED PASS FOUR WAY STOP, PROCEED ALONG R28 TO ENGEN GARAGE, DROP OFF AND PICK UP, THEN PROCEED STRAIGHT ALONG A ROAD LEADING TO VEREENIGING THEN TURN LEFT INTO A ROAD LEADING TO POORTJIE TAXI RANK, DROP OFF AND LOAD AND RETURN THE SAME ROUTE.

1)	AOGPGP0110138 7	2) G D LUMBELA 6208055055183	3) 168 KHOMOEAHLABA STREET, BEKKERSDAL, WESTONARIA, 1780 GREATER WESTONARIA TRANSPORT SERVICES	
4)	not available	New OL	5) 1 x 14 (Seating)	
6)			Gazette Number:	WR30 (18 Apr 2012)

- 7.1.) Proposed List of Routes
- 7.1.1.) Minibus taxi-type service
- 7.1.1.1. BEKKERSDAL MAIN TAXI RANK KHOMO-EA-HLABA (Origin), POORTJIE MAIN TAXI RANK (Destination) -GPWRDMGWTS0516(1000141001H000050380)FROM BEKKERSDAL MAIN RANK KHOMO-EA-HLABA STREET, LOAD, TURN LEFT INTO R28, PROCEED PAST SIMUNYE SETTLEMENT, PROCEED PASS FOUR WAY STOP, PROCEED ALONG R28 TO ENGEN GARAGE, DROP OFF AND PICK UP, THEN PROCEED STRAIGHT ALONG A ROAD LEADING TO VEREENIGING THEN TURN LEFT INTO A ROAD LEADING TO POORTJIE TAXI RANK, DROP OFF AND LOAD AND RETURN THE SAME ROUTE.
- 7.1.1.2. WESTONARIA MAIN TAXI RANK (DAVIES STREET) (Origin), WESTERN AREAS MINE MAIN TAXI RANK (Destination) - GPWRDMGWTS0508(1000141001GV00050381)FROM WESTONARIA DAVIES STREET RANK, LOAD, PROCEED INTO PRESIDENT STREET, PROCEED INTO VAN RIEBECK STREET, PROCEED INTO NEPTUNUS STREET, THEN TURN RIGHT INTO R28, PROCEED AND TURN LEFT INTO N12, THEN TURN RIGHT INTO A PRIVATE ROAD LEADING STRAIGHT TO WESTERN AREAS MINE TAXI RANK, DROP OFF AND LOAD AND RETURN THE SAME ROUTE.
- 7.1.1.3. BEKKERSDAL MAIN TAXI RANK KHOMO-EA-HLABA (Origin), LEEUDOORN MINE TAXI RANK (Destination) -

GPWRDMGWTS0533(1000141001GY00050382)FROM BEKKERSDAL MAIN RANK, LOAD, TURN LEFT INTO KHOMO-EA-HLABA STREET, PROCEED AND TURN LEFT INTO R28, THEN TURN RIGHT INTO N12, TURN LEFT INTO PRIVATE ROAD PASSING GLENHARVIE, THEN TURN RIGHT INTO LEEUDORN MINE TAXI RANK, DROP OFF AND LOAD. AND RETURN SAME ROUTE

- 7.1.1.4. BEKKERSDAL MAIN TAXI RANK KHOMO-EA-HLABA (Origin), LIBANON MINE TAXI RANK (Destination) -GPWRDMGWTS0534(1000141001GZ00050383)FROM BEKEKRSDAL MAIN RANK, LOAD, TURN LEFT INTO KHOMO-EA-HLABA STREET, PROCEED AND TURN LEFT INTO R28, TURN RIGHT INTO VANDERBIJL STREET, TURN LEFT AND PROCEED OVER RAILWAY LINE, TURN RIGHT INTO BRIDGES STREET, THEN PROCEED STRAIGHT TO LIBANON MINE TAXI RANK, DROP OFF AND LOAD RETURN USING SAME ROUTE BACK TO BEKKERSDAL
- 7.1.1.5. BEKKERSDAL MAIN TAXI RANK KHOMO-EA-HLABA (Origin), CARLETONVILLE MAIN TAXI RANK (Destination) -GPWRDMGWTS0535(10001410000M10050385)FROM BEKKERSDAL MAIN RANK, LOAD, TURN LEFT INTO KHOMO-EA-HLABA STREET, PROCEED AND TURN LEFT INTO R28, PROCEED TILL FOUR-WAY STOP (JHB-POTCH), TURN RIGHT INTO N12 WEST, PROCEED AND TURN RIGHT INTO R501, PROCEED UNTIL FOUR-WAY STOP, TURN RIGHT INTO ADNEW STREET, PROCEED OVER RAILWAY LINE INTO AGATE STREET, PROCEED ACROSS ANNAN ROAD, PROCEED INTO ONXY AVENUE, THEN TURN LEFT INTO CARLETONVILLE TAXI RANK, DROP OFF AND LOAD AND BACK THE SAME ROUTE
- 7.1.1.6. BEKKERSDAL MAIN TAXI RANK KHOMO-EA-HLABA (Origin), KLOOF MINE TAXI RANK (Destination) -GWRDMGWTS0536(1000141001GX00050384)FROM BEKKERSDAL MAIN RANK, LOAD, TURN LEFT INTO KHOMO-EA-HLABA STREET, PROCEED AND TURN LEFT INTO R28, TURN RIGHT INTO N12, THEN TURN LEFT INTO ROAD PASSING GLENHARVIE, THEN TURN LEFT INTO PRIVATE ROAD LEADING STRAIGHT TO KLOOF MINE TAXI RANK, DROP OFF AND LOAD AND RETURN BACK SAME ROUTE
- 7.1.1.7. BEKKERSDAL MAIN TAXI RANK KHOMO-EA-HLABA (Origin), ELISBURG MINE TAXI RANK (Destination) -GPWRDMGWTS0537(1000141001GW00050386)FROM BEKKERSDAL MAIN RANK, LOAD, TURN LEFT INTO KHOMO-EA-HLABA STREET, PROCEED AND TURN LEFT INTO R28, TURN RIGHT INTO N12, PROCEED STRAIGHT UNTIL TURNING RIGHT INTO ROAD PASSING HILLSHAVEN, TURN LEFT INTO ROAD LEADING TO ELISBURG MINE TAXI RANK, DROP OFF AND LOAD AND RETURN BACK TO BEKKERSDAL PASS WESTONARIA
- 7.1.1.8. BEKKERSDAL MAIN TAXI RANK KHOMO-EA-HLABA (Origin), LENASIA & BARA MAIN TAXI RANK (STATRADE ROUTE MALL) (Destination) - GPWRDMGWTS0521(1000141001H200050390)FROM BEKKERSDAL MAIN RANK, RIGHT INTO KHOMO-EA-HLABA STREET, LOAD, THEN TURN LEFT INTO R28, THEN TURN LEFT INTO N12 LEADING TO JOHANNESBURG, THEN TURN RIGHT INTO R558 LEADING TO LENASIA, THEN TURN LEFT AND PROCEED OVER THE RAILWAY CROSSING, PROCEED TO MAIN RANK TRADE ROUTE MALL, DROP OFF, THEN BACK TO N12 LEADING TO JOHANNESBURG, THEN TURN LEFT INTO OLD POTCHEFSTROOM ROAD, STRAIGHT, PASS PROTEA GARDENS MALL, DROP OFF, PROCEED TO MOROKA POLICE STATION, DROP OFF ALONG THE ROAD, PROCEED TO PIMVILLE, DROP OFF, PROCEED TO BARAGWANATH TAXI RANK, DROP OFF AND LOAD AND RETURN THE SAME ROUTE.
- 7.1.1.9. BEKKERSDAL MAIN TAXI RANK KHOMO-EA-HLABA (Origin), VENTERSPOST AND TOWNSHIP PICK UP POINT NEXT TO POST OFFICE (Destination) - GPWRDMGWTS0532(1000141001H100050387)FROM BEKKERSDAL MAIN RANK, LOAD, TURN LEFT INTO KHOMO-EA-HLABA STREET, PROCEED STRAIGHT AND PASS THE R28, TURN RIGHT INTO A ROAD LEADING TO VENTERSPOST, PROCEED AND DROP OFF AT STOP SIGN, TURN RIGHT INTO VENTERSPOST PRIVATE ROAD, PROCEED AND ENTER VENTERSPOST TOWNSHIP TEMPORARY TAXI RANK NEXT TO POST OFFICE, DROP OFF AND LOAD. RETURN BACK THE SAME ROUTE
- 7.1.1.1 BEKKERSDAL MAIN TAXI RANK KHOMO-EA-HLABA (Origin), COOKE 1, 2,3 & DOORNKOP MINE TAXI RANK (Destination) - GPWRDMGWTS0530(1000141001HA10050389)FROM BEKKERSDAL MAIN RANK, LOAD, TURN LEFT INTO KHOMO-EA-HLABA STREET, TURN LEFT INTO PANYA-PANYA STREET, THEN PROCEED TOWARDS THE NORTH-WEST, EXIT INTO THE ROAD BETWEEN R28 & R559, THEN TURN RIGHT INTO COOKE 2 MINE RANK, DROP OFF AND LOAD, PROCEED TO COOKE 3 MINE RANK, DROP OFF AND LOAD,PROCEED TO COOKE 1 MINE RANK, DROP OFF AND LOAD,RETURN BACK TO R559, PROCEED AND TURN LEFT INTO R558, PROCEED AND RETURN THE SAME ROUTE TO BEKKERSDAL
- 7.1.1.1 BEKKERSDAL MAIN TAXI RANK KHOMO-EA-HLABA (Origin), LERATON HOSPITAL TAXI RANK (Destination) -GPWRDMGWTS0531(1000141001H910050388)FROM BEKKERSDAL MAIN RANK, LOAD, TURN LEFT INTO KHOMO-EA-HLABA STREET, TURN LEFT INTO PANYA-PANYA STREET, PROCEED TO THE NORTH WEST EXIT,

TURN RIGHT INTO THE ROAD BETWEEN R28 & R558, THEN STRAIGHT AND TURN LEFT INTO R559. THEN STRAIGHT AND PASS A FOURWAY STOP, AND LEFT INTO LERATONG HOSPITAL MAIN TAXI RANK, DROP OFF AND LOAD

AND RETURN SAME ROUTE

7.1.1.1 BEKKERSDAL MAIN TAXI RANK KHOMO-EA-HLABA (Origin), WESTONARIA MAIN TAXI RANK (EDWARD STREET) (Destination) - GPWRDMGWTS0505(1000141001GU00050392)FROM BEKKERSDAL MAIN TAXI RANK, LOAD, TURN RIGHT INTO KHOMO-EA-HLABA STREET, PROCEED AND TURN LEFT INTO R28, PROCEED AND TURN RIGHT INTO VAN DER BEIJL STREET. DROP OFF AND PICK UP, PROCEED TO GRINAKER, DROP OFF AND PICK UP, THEN TURN LEFT TO RAILWAY CROSSING, THEN TURN RIGHT INTO INDUSTRIAL AREA INTO DARFCALL STREET, PROCEED AND TURN LEFT INTO EDWARD AVENUE, PROCEED AND TURN RIGHT INTO THE WESTONARIA EDWARD STREET TAXI RANK. DROP OFF AND LOAD.

RETURN THE SAM EROUTE

ALTERNATIVELY: FROM R28, DROP OFF AT REAKAGA ROAD, PROCEED AND TURN BACK INTO EDWARD STREET, PROCEED ON EDWARD AND DROP OFF ALONG THE ROAD, PROCEED UNTIL YOU EBTER THE WESTONARION EDWARD STREET TAXI RANK

RETURN: TURN RIGHT INTO FORBES STREET, TURN LEFT INTO BOTHA STREET, TURN RIGHT INTO EDWARD STREET, AND PROCEED THROUGH THE SAME ROUTE TO BEKKERSDAL MAIN TAXI RANK.

- 7.1.1.1 BEKKERSDAL MAIN TAXI RANK KHOMO-EA-HLABA (Origin), WESTERN AREAS MINE MAIN TAXI RANK (Destination) - GPWRDMGWTS0517(1000141001GV00050391)FROM BEKKERSDAL MAIN RANK KHOMO-EA-HLABA STREET, LOAD, TURN LEFT INTO R28 PROCEED, PROCEED PAST SIMUNYE SETTLEMENT, PROCEED TO FOUR WAY STOP, DROP OFF AND LOAD THEN TURN LEFT INTO N12, THEN TURN RIGHT INTO A PRIVATE ROAD LEADING STRAIGHT TO WESTERN AREAS MINE TAXI RANK, DROP OFF AND LOAD AND RETURN THE SAME ROUTE
- 7.1.1.1 BEKKERSDAL MAIN TAXI RANK KHOMO-EA-HLABA (Origin), CARLETONVILLE MAIN TAXI RANK (Destination) -GPWRDMGWTS0529(10001410000M10050393)FROM BEKKERSDAL TAXI RANK ON KHOMO-EA-HLABA STREET, LOAD, TURN LEFT INTO R28, PROCEED PAST SIMUNYE SETTLEMENT UNTIL FOURWAY STOP (JOHANNESBURG-POTCHEFSTROOM). TURN RIGHT INTO N12 WEST, PROCEED AND TURN RIGHT INTO R501, PROCEED TO COROBRICK, DROP OFF, PROCEED TO EAST-DRIEFONTEIN ROAD, DROP OFF, PROCEED TO WEST-DRIEFONTEIN ROAD, DROP OFF, PROCEED TO FOURWAY STOP, TURN RIGHT INTO AGNEW ROAD, PROCEED OVER RAILWAY LINE INTO AGATE STREET, PROCEED PASS ANNAN ROAD, THEN TURN INTO ONXY AVENUE, AND THEN TURN LEFT INTO CARLETONVILLE TAXI RANK, DROP OFF AND LOAD AND BACK THE SAME ROUTE
- 7.1.1.1 WESTONARIA MAIN TAXI RANK (FORGES STREET) (Origin), RANDFONTEIN STATION MAIN TAXI RANK (Destination) - GPWRDMGWTS0501(1001GT1001G110050397)FROM WESTONARIA FORBES STREET MAIN TAXI RANK, LOAD, PROCEED INTO FORBES STREET, PROCEED INTO BOTHA STREET, PROCEED TO EDWARD STREET, PROCEED INTO R28, DROP-OFF AND LOAD NEXT TO SEGAETSHO ROAD, PROCEED TO NGQONYELA STREET, DROP -OFF AND PICK UP, PROCEED TO FOUR WAYS STOP, DROP OFF, PROCEED TO RANDFONTEIN MAIN REEF ROAD AND THEN TURN LEFT INTO TWEEDE STREET, TURN RIGHT INTO VILLAGE STREET, DROP OFF, PROCEED TO SUTHERLAND STREET, TURN RIGHT INTO RANDFONTEIN STATION MAIN TAXI RANK, DROP OFF AND LOAD RETURN THE SAME ROUTE
- 7.1.1.1 BEKKERSDAL MAIN TAXI RANK KHOMO-EA-HLABA (Origin), JOHANNESBURG WANDERES MAIN RANK (Destination) - GPWRDMGWTS0524(1000141001H600050394)FROM BEKKERSDAL TAXI RANK, LOAD, PROCEED ÌNTO KHOMO-EA-HLABA STREET, PROCEED PASS BEKKERSDAL WEST CLINIC UNTIL STOP SIGN, TURN RIGHT INTO R28. AT THE FOUR-WAY STOP, TURN LEFT INTO N12, PROCEED PASS ZUURBEKOM GARAGE, DROP OFF AND PICK UP, PROCEED TO LENZ N12 ROBOT, DROP OFF ALONG THE ROAD, PROCEED PASS THE SOWETO TURN-OFF, PROCEED ON N12, TURN LEFT INTO M2 EAST AND THEN TURN INTO RISSIK STREET. TURN RIGHT INTO BREE STREET AND THEN TURN LEFT INTO WANDERERS STREET, PROCEED AND ENTER WANDERES TAXI RANK, DROP OFF AND LOAD AND BACK THE SAME ROUTE.
- 7.1.1.1 BEKKERSDAL MAIN TAXI RANK KHOMO-EA-HLABA (Origin), MACHAENENG TAXI RANK (Destination) -GPWRDMGWTS0547(1000141001H800050395)FROM BEKKERSDAL TAXI RANK, LOAD, TURN LEFT INTO KHOMO-EA-HLABA STREET, PROCEED AND TURN LEFT INTO R28 TO VEREENIGING, PROCEED AND PASS THE JHB-POTCH FOUR-WAY STOP, PROCEED ON R28 AND TURN LEFT INTO GOLDEN HIGHWAY, AND TURN RIGHT INTO EVATON. COLLECT HAWKERS FROM THE FOLLOWING ADDRESS - 293 AVENDAL RD, 276 BATES ROAD, 293 WEST ROAD, 380 AVONDAL ROAD, 277 AVONDAL RD BACK THE SAME ROUTE

- 7.1.1.1 BEKKERSDAL MAIN TAXI RANK KHOMO-EA-HLABA (Origin), RANDFONTEIN STATION MAIN TAXI RANK (Destination) - GPWRDMGWTS0525(1000141001G110050398)FROM KHOMO-EA-HLABA STREET, LOAD, TURN RIGHT INTO R28 TO RANDFONTEIN, PROCEED TO PELZVALLEY ROAD, DROP OFF AND PICK UP ALONG THE ROAD, PROCEED TO SEGAETSHO ROAD, DROP OFF AND PICK UP, PROCEED TO NGQONYELA STREET, DROP OFF AND PICK UP, PROCEED TO FOUR WAY STOP, DROP OFF, PROCEED TO RANDFONTEIN MAIN REEF ROAD, TURN LEFT INTO TWEEDE STREET, AND TURN RIGHT INTO VILLAGE STREET, DROP OFF, PROCEED TO SUTHERLAND STREET, TURN LEFT AND ENTER RANDFONTEIN STATION MAIN TAXI RANK, DROP OFF AND LOAD AND RETURN SAME ROUTE.
- 7.1.1.1 WESTONARIA MAIN TAXI RANK (DAVIES STREET) (Origin), LEEUDOORN MINE TAXI RANK (Destination) -GPWRDMGWTS0512(1000VO1001GY00050399)FROM WESTONARIA DAVIES STREET MAIN RANK, LOAD, TURN LEFT INTO PRESIDENT STEIN STREET, PROCEED AND TURN RIGHT INTO VAN BIEBEEK STREET, TURN RIGHT INTO JAN BLIGNAUT ROAD, PROCEED AND JOIN N12 LEADING TO POTCEFSTROOM, THEN TURN LEFT INTO A PRIVATE ROAD, DROP OFF AND LOAD, PROCEED PASS GLENHARVIE, THEN TURN RIGHT INTO A PRIVATE ROAD LEADING TO LEEUDORN MINE TAXI RANK, DROP OFF AND LOAD AND RETURN THE SAME ROUTE
- 7.1.1.2 WESTONARIA MAIN TAXI RANK (DAVIES STREET) (Origin), LENASIA & BARA STATION MAIN TAXI RANK (TRADE ROUTE MALL) (Destination) GPWRDMGWTS0522(1000VO1001H300050403)FROM WESTONARIA DAVIES STREET RANK, LOAD, PROCEED INTO PRESIDENT STREET, PROCEED INTO VAN RIEBEECK STREET, PROCEED INTO NEPUTUNUS STREET, TURN RIGHT INTO R28, THEN LEFT INTO N12, PROCEED TO ZUURBEKOM GARAGE, DROP OFF AND LOAD, PROCEED INTO R558, LEADING TO LENASIA, PROCEED OVER THE RAILWAY CROSSING, PROCEED TO TRADE ROUTE MALL MAIN RANK, DROP OFF BACK, RETURN BACK TO N12 LEADING TO JOHANNESBURG, THEN TURN LEFT INTO OLD POTCHEFSTROOM ROAD, PROCEED TO PROTEA GARDEN MALL, DROP OFF, PROCEED TO MOROKA POLICE STATION, DROP OFF ALONG THE ROAD, PROCEED TO PINVILLE, DROP OFF ALONG THE ROAD , PROCEED TO BARAGWANATH TAXI RANK, DROP OFF AND LOAD. AND RETURN THE SAME ROUTE
- 7.1.1.2 WESTONARIA MAIN TAXI RANK (DAVIES STREET) (Origin), POORTJIE MAIN TAXI RANK (Destination) -GPWRDMGWTS0515(1000VO1001H000050400)FROM WESTONARIA DAVIES STREET RANK, LOAD, PROCEED INTO PRESIDENT STREET, PROCEED INTO NEPTUNUS STREET, THEN TURN RIGHT INTO R28, PROCEED PASS FOUR WAY STOP, ALONG R28 DROP OFF, PROCEED TO ENGEN GARAGE DROP OFF AND PICK UP, PROCEED TO JACHFONTEIN, DROP OFF AND PICK UP, PROCEED AND TURN LEFT INTO A ROAD LEADING TO POORTJIE MAIN RANK, DROP OFF AND LOAD AND RETURN THE SAME ROUTE
- 7.1.1.2 WESTONARIA MAIN TAXI RANK (DAVIES STREET) (Origin), ELISBURG MINE TAXI RANK (Destination) -GPWRDMGWTS0509(1000VO1001GW00050402)FROM WESTONARIA DAVIES STREET RANK, LOAD, PROCEED INTO PRESIDENT STREET, PROCEED INTO VAN RIEBEECK STREET, PROCEED INTO NEPTUNUS STREET, THEN TURN RIGHT INTO R28, PROCEED PASS FOUR WAY STOP, DROP OFF AND PICK UP ALONG R28, PROCEED INTO R28 ROAD LEADING TO VEREENIGING, THEN TURN RIGHT INTO A PRIVATE ROAD PASSING HILLSHAVEN, DROP OFF AND PICK UP, THEN PROCEED INTO D1520 ROAD, TURN LEFT INTO A PRIVATE ROAD LEADING TO ELISBURG MINE TAXI RANK. DROP OFF AND LOAD AND RETURN THE SAME ROUTE.
- 7.1.1.2 BEKKERSDAL MAIN TAXI RANK KHOMO-EA-HLABA (Origin), WESTERN AREAS MINE MAIN TAXI RANK (Destination) - GPWRDMGWTS0538(1000VO1001GV00050401)FROM BEKKERSDAL MAIN TAXI RANK, LOAD, TURN LEFT INTO KHOMO-EA-HLABA STREET, TURN LEFT INTO R28, PROCEED PAST SIMUNYE SETTLEMENT, TURN LEFT INTO N12, THEN TURN RIGHT INTO PRIVATE ROAD LEADING TO WESTERN AREAS MINE TAXI RANK, DROP OFF AND LOAD. AND RETURN THE SAME ROUTE
- 7.1.1.2 WESTONARIA MAIN TAXI RANK (DAVIES STREET) (Origin), KLOOF MINE TAXI RANK (Destination) -GPWRDMGWTS0510(1000VO1001GX00050404)FROM WESTONARIA DAVIES STREET TAXI RANK, LOAD, TURN LEFT INTO PRESIDENT STYN STREET, TURN RIGHT INTO VAN RIEBEECK STREET, TURN RIGHT INTO JAN BLIGNAUT STREET, THEN TURN RIGHT INTO N12 LEADING TO POTCHEFSTROOM, THEN TURN LEFT INTO A PRIVATE ROAD, DROP OFF AND PICK UP, TURN LEFT INTO BURNSKLOOF DRIVE, DROP OFF NEXT TO TOTAL GARAGE, PROCEED AND TURN LEFT INTO WATERKLOOF STREET, PROCEED PASS FOURWAY STOP, TURN RIGHT INTO BLOMSKLOOF DRIVE, PROCEED AND DROP OFF, AND PICK UP AT SPAR, PROCEED AND TURN RIGHT INTO BLOMSKLOOF STREET, DROP OFF, PROCEED AND TURN LEFT INTO PROTEA AVENUE, DROP OFF, TURN BACK AT PINE STREET AND RETURN ALONG PROTEA AVENUE, TURN LEFT INTO GLENHARVIE ROAD, PROCEED PASS KLOOF MINE MAIN OFFICES, PROCEED AND TURN LEFT NEXT TO THE KLOOF OLD POST OFFICES, PROCEED AND TURN RIGHT INTO THE MINE MAIN GATE, PROCEED INTO THE MINE TAXI RANK, DROP OFF AND LOAD.RETURN THE SAME ROUTE

- 7.1.1.2 WESTONARIA MAIN TAXI RANK (EDWARD STREET) (Origin), COOKE 3 MINE TAXI RANK (Destination) -GPWRDMGWTS0527(1001GU1001HB10050405)FROM WESTONARIA EDWARD STREET MAIN TAXI RANK, LOAD, TURN RIGHT FORBES STREET, PROCEED AND TURN LEFT INTO VAN REEBIEK STREET, TURN LEFT INTO NEPTUNUS STREET, TURN RIGHT INTO R28, TURN LEFT INTO N12, PROCEED PASS SIMUNYE EXT 4, TURN LEFT INTO COOK SECTION PRIVATE RD, PROCEED ACROSS RAILWAY LINE, PROCEED AND ENTER COOK 3 MINE TAXI RANK, DROP OFF AND LOAD. RETURN THE SAME ROUTE
- 7.1.1.2 WESTONARIA MAIN TAXI RANK (DAVIES STREET) (Origin), VENTERSPOST AND TOWNSHIP PICK UP POINT NEXT TO POST OFFICE (Destination) - GPWRDMGWTS0520(1001GU1001H100050406)FROM WESTONARIA FORBES RANK, LOAD, TURN LEFT INTO FORBES STREET, THEN LEFT INTO CONDRINGTON STREET, THEN RIGHT OVER THE RAILWAY CROSSING, PROCEED AND TURN LEFT INTO VANDERBIJL STREET, PROCEED STRAIGHT TO VENTERPOST MINE, DROP OFF AND LOAD, THEN PROCEED TO VENTERPOST TOWNSHIP, DROP OFF AND LOAD. AND RETURN THE SAME ROUTE.
- 7.1.1.2 WESTONARIA MAIN TAXI RANK (DAVIES STREET) (Origin), LIBANON MINE TAXI RANK (Destination) -GPWRDMGWTS0514(1000VO1001GZ00051614)FROM WESTONARIA DAVIES STREET TAXI RANK, LOAD, TURN LEFT INTO PRESIDENT STYN STREET, TURN RIGHT INTO BOTHA STREET WHICH JOINS BRIDGES STREET, THEN PROCEED STRAIGHT TO LIBANON MINE TAXI RANK. DROP OFF AND LOAD. AND RETURN THE SAME ROUTE
- 7.1.1.2 WESTONARIA MAIN TAXI RANK (DAVIES STREET) (Origin), CARLETONVILLE MAIN TAXI RANK (Destination) -GPWRDMGWTS0528(1000VO10000M10051617)FROM DAVIES STREET TAXI RANK, LOAD, PROCEED INTO ALLEN STREET, TURN RIGHT INTO BOTHA STREET, TURN LEFT INTO LIBANON GOLD MINE PRIVATE ROAD, THEN TURN RIGHT INTO N12 (JOHANNESBURG-POTCHEFSTROOM ROAD), THEN TURN RIGHT INTO R501, PROCEED PASS COROBRICK, DROP OFF, PROCEED TO EAST-DRIEFONTEIN ROAD, DROP OFF, PROCEED TO WEST-DRIEFONTEIN ROAD, DROP OFF, PROCEED TO FOUR WAY STOP, TURN INTO AGNEW STREET, PROCEED OVER RAILWAY LINE INTO AGATE STREET,PROCEED PASS ANNAN ROAD, THEN TURN INTO ONYX AVENUE, THEN TURN LEFT INTO CARLETONVILLE TAXI RANK, DROP OFF AND LOAD. AND BACK SAME ROUTE.
- 7.1.1.2 WESTONARIA MAIN TAXI RANK (DAVIES STREET) (Origin), RANDFONTEIN STATION MAIN TAXI RANK (Destination) - GPWRDMGWTS0526(1001GT1001G110050407)FROM FORBES STREET TAXI RANK, LOAD, PROCEED INTO FORBES STREET, PROCEED INTO BOTHA STREET, PROCEED UP TO EDWARDS STREET, TURN RIGHT INTO R28, PROCEED TO PEZVALLEY ROAD, DROP OFF, PROCEED TO SEGAETSHO ROAD DROP OFF, PROCEED TO NGQONYELA STREET, DROP OFF, PROCEED TO FOUR-WAY STOP, DROP OFF, PROCEED TO MAIN REEF ROAD IN RANDFONTEIN, TURN LEFT INTO TWEEDE STREET, TURN RIGHT INTO VILLAGE STREET, DROP OFF, PROCEED TO SUTHERLAND STREET, TURN LEFT INTO RANDFONTEIN STATION TAXI RANK, DROP OFF AND LOAD AND RETURN THE SAME ROUTE.
- 7.1.1.3 BEKKERSDAL MAIN TAXI RANK KHOMO-EA-HLABA (Origin), LEEUDOORN MINE TAXI RANK (Destination) -GPWRDMGWTS0511(1001H51001GY00051613)FROM BEKKERSDAL MAIN TAXI RANK, LOAD, TURN RIGHT INTO KHOMO-EA-HLABA STREET, PROCEED TO R28 ROAD, TURN LEFT INTO R28, THEN TURN RIGHT INTO N12, LEADING TO POTCHEFSTROOM, THEN TURN LEFT INTO A PRIVATE ROAD, DROP OFF AND LOAD, PROCEED PASS GLENHARVIE, THEN TURN RIGHT INTO A PRIVATE ROAD LEADING TO LEEUDORN MINE TAXI RANK DROP OFF AND LOAD AND RETURN THE SAME ROUTE.
- 7.1.1.3 BEKKERSDAL MAIN TAXI RANK KHOMO-EA-HLABA (Origin), LIBANON MINE TAXI RANK (Destination) -GPWRDMGWTS0513(1001H51001GZ00050376)FROM BEKEKRSDAL MAIN RANK, LOAD, TURN LEFT INTO KHOMO-EA-HLABA STREET, PROCEED TO R28 ROAD,TURN LEFT INTO R28, TURN RIGHT INTO VANDERBIJL STREET, TURN LEFT AND PROCEED OVER THE RAIL-WAY CROSSING,THEN TURN RIGHT AND LEFT THEN PROCEED STRAIGHT AND TURN RIGHT INTO BRIDGES STREET, PROCEED STRAIGHT TO LIBANON MINE TAXI RANK, DROP OFF AND LOAD RETURN USING SAME ROUTE BACK TO BEKKERSDAL
- 7.1.1.3 BEKKERSDAL MAIN TAXI RANK KHOMO-EA-HLABA (Origin), POORTJIE MAIN TAXI RANK (Destination) -GWRDMGWTS0539(1001H51001H000050377)FROM BEKKERSDAL KHOMO-EA-HLABA TAXI RANK, LOAD, TURN LEFT INTO KHOMO-EA-HLABA STREET, PROCEED AND TURN LEFT INTO R28, PROCEED PASS FOURWAY STOP (JHB-POTCH), PROCEED ON R28 AND ENTER POORTJIE MAIN TAXI RANK, DROP OFF AND LOAD AND BACK USING SAME ROUTE TO BEKKERSDAL VIA WESTONARIA
- 7.1.1.3 BEKKERSDAL MAIN TAXI RANK KHOMO-EA-HLABA (Origin), KLOOF MINE TAXI RANK (Destination) -GPWRDMGWTS0519(1001H51001GX00050378)FROM BEKKERSDAL MAIN RANK INTO KHOMO-EA-HLABA STREET, LOAD, TURN LEFT INTO R28, PROCEED PAST SIMUNYE SETTLEMENT INTO FOURWAY STOP, THEN

TURN RIGHT INTO N12, PROCEED TILL PROTEA, DROP OFF AND LOAD ALONG THE ROAD, PROCEED TILL LIBANON PRIVATE ROAD, DROP OFF AND PICK UP ALONG THE ROAD, PROCEED AND TURN LEFT INTO GLENHARVIE PRIVATE ROAD, PROCEED AND TURN LEFT INTO BARNSKLOOF DRIVE, DROP OFF AND PICK UP NEXT TO TOTAL GARAGE, PROCEED AND DROP OFF ALONG THE ROAD TILL STOP SIGN, THEN TURN LEFT INTO WATERSKLOOF STREET, PROCEED PASSING FOUR-WAY STOP, TURN RIGHT INTO BLOMSKLOOF STREET, DROP OFF AND PICK UP AT SPAR, PROCEED AND TURN RIGHT INTO DEVILLIERS KLOOF STREET, DROP OFF AND PICK UP TILL T-JUNCTION, TURN LEFT INTO PROTEA STREET, PROCEED AND DROP OFF/PICK UP TILL PINE STREET AND RETURN THE SAME ROUTE, TURN LEFT INTO GLENHARVIE/KLOOF PRIVATE ROAD, PROCEED PASS KLOOF MINE OFFICES, DROP OFF AND PICK UP ALONG THE ROAD, PROCEED TO THREE WAY STOP AND TURN LEFT INTO KLOOF MINE TAXI RANK, DROP OFF AND LOAD AND BACK THE SAME ROUTE.

7.1.1.3 BEKKERSDAL MAIN TAXI RANK KHOMO-EA-HLABA (Origin), ELISBURG MINE TAXI RANK (Destination) -GPWRDMGWTS0518(1000141001GW00050379)FROM BEKKERSDAL MAIN RANK INTO KHOMO-EA-HLABA STREET, LOAD; PROCEED TO R28 ROAD, TURN LEFT INTO R28, THEN PROCEED STRAIGHT AND CROSS THE FOUR WAY STOP, DROP OFF AND PICK UP, THEN TURN RIGHT INTO A ROAD WHICH PASSES HILLSHAVEN, THEN TURN LEFT INTO A ROAD LEADING TOWARD THE MINE AND TURN LEFT INTO A PRIVATE MINE ROAD LEADING TO ELISBURG MINE RANK AND RETURN THE SAME ROUTE

1) AOGPGP0110145 2) R.K MUFAMADI 6312205159083 9	3) 754 SISULU STREET, ZENZELE, RANDFONTEIN, 1759 GREATER WESTONARIA TRANSPORT SERVICES
4) not available New OL6)	5) 1 x 13 (Seating) Gazette Number: WR30 (18 Apr 2012)

- 7.1.) Proposed List of Routes
- 7.1.1.) Minibus taxi-type service
- 7.1.1.1. BEKKERSDAL MAIN TAXI RANK KHOMO-EA-HLABA (Origin), KLOOF MINE TAXI RANK (Destination) -GPWRDMGWTS0519(1001H51001GX00050378)FROM BEKKERSDAL MAIN RANK INTO KHOMO-EA-HLABA STREET, LOAD, TURN LEFT INTO R28, PROCEED PAST SIMUNYE SETTLEMENT INTO FOURWAY STOP, THEN TURN RIGHT INTO N12, PROCEED TILL PROTEA, DROP OFF AND LOAD ALONG THE ROAD, PROCEED TILL LIBANON PRIVATE ROAD, DROP OFF AND PICK UP ALONG THE ROAD, PROCEED AND TURN LEFT INTO GLENHARVIE PRIVATE ROAD, PROCEED AND TURN LEFT INTO BARNSKLOOF DRIVE, DROP OFF AND PICK UP NEXT TO TOTAL GARAGE, PROCEED AND DROP OFF ALONG THE ROAD TILL STOP SIGN, THEN TURN LEFT INTO WATERSKLOOF STREET, PROCEED PASSING FOUR-WAY STOP, TURN RIGHT INTO BLOMSKLOOF STREET, DROP OFF AND PICK UP AT SPAR, PROCEED AND TURN RIGHT INTO DEVILLIERS KLOOF STREET, DROP OFF AND PICK UP AT SPAR, PROCEED AND TURN RIGHT INTO DEVILLIERS KLOOF STREET, DROP OFF AND PICK UP TILL T-JUNCTION, TURN LEFT INTO PROTEA STREET, PROCEED AND DROP OFF/PICK UP TILL PINE STREET AND RETURN THE SAME ROUTE, TURN LEFT INTO GLENHARVIE/KLOOF PRIVATE ROAD, PROCEED PASS KLOOF MINE OFFICES, DROP OFF AND PICK UP ALONG THE ROAD, PROCEED TO THREE WAY STOP AND TURN LEFT INTO KLOOF MINE TAXI RANK, DROP OFF AND LOAD AND BACK THE SAME ROUTE.
- 7.1.1.2. BEKKERSDAL MAIN TAXI RANK KHOMO-EA-HLABA (Origin), ELISBURG MINE TAXI RANK (Destination) -GPWRDMGWTS0518(1000141001GW00050379)FROM BEKKERSDAL MAIN RANK INTO KHOMO-EA-HLABA STREET, LOAD; PROCEED TO R28 ROAD, TURN LEFT INTO R28, THEN PROCEED STRAIGHT AND CROSS THE FOUR WAY STOP, DROP OFF AND PICK UP, THEN TURN RIGHT INTO A ROAD WHICH PASSES HILLSHAVEN, THEN TURN LEFT INTO A ROAD LEADING TOWARD THE MINE AND TURN LEFT INTO A PRIVATE MINE ROAD LEADING TO ELISBURG MINE RANK AND RETURN THE SAME ROUTE
- 7.1.1.3. BEKKERSDAL MAIN TAXI RANK KHOMO-EA-HLABA (Origin), POORTJIE MAIN TAXI RANK (Destination) -GWRDMGWTS0539(1001H51001H000050377)FROM BEKKERSDAL KHOMO-EA-HLABA TAXI RANK, LOAD, TURN LEFT INTO KHOMO-EA-HLABA STREET, PROCEED AND TURN LEFT INTO R28, PROCEED PASS FOURWAY STOP (JHB-POTCH), PROCEED ON R28 AND ENTER POORTJIE MAIN TAXI RANK, DROP OFF AND LOAD AND BACK USING SAME ROUTE TO BEKKERSDAL VIA WESTONARIA
- 7.1.1.4. BEKKERSDAL MAIN TAXI RANK KHOMO-EA-HLABA (Origin), LIBANON MINE TAXI RANK (Destination) -GPWRDMGWTS0513(1001H51001GZ00050376)FROM BEKEKRSDAL MAIN RANK, LOAD, TURN LEFT INTO KHOMO-EA-HLABA STREET, PROCEED TO R28 ROAD,TURN LEFT INTO R28, TURN RIGHT INTO VANDERBIJL STREET, TURN LEFT AND PROCEED OVER THE RAIL-WAY CROSSING,THEN TURN RIGHT AND LEFT THEN PROCEED STRAIGHT AND TURN RIGHT INTO BRIDGES STREET, PROCEED STRAIGHT TO LIBANON MINE TAXI

RANK, DROP OFF AND LOAD RETURN USING SAME ROUTE BACK TO BEKKERSDAL

- 7.1.1.5. BEKKERSDAL MAIN TAXI RANK KHOMO-EA-HLABA (Origin), LEEUDOORN MINE TAXI RANK (Destination) -GPWRDMGWTS0511(1001H51001GY00051613)FROM BEKKERSDAL MAIN TAXI RANK, LOAD, TURN RIGHT INTO KHOMO-EA-HLABA STREET, PROCEED TO R28 ROAD, TURN LEFT INTO R28, THEN TURN RIGHT INTO N12, LEADING TO POTCHEFSTROOM, THEN TURN LEFT INTO A PRIVATE ROAD, DROP OFF AND LOAD, PROCEED PASS GLENHARVIE, THEN TURN RIGHT INTO A PRIVATE ROAD LEADING TO LEEUDORN MINE TAXI RANK DROP OFF AND LOAD AND RETURN THE SAME ROUTE.
- 7.1.1.6. WESTONARIA MAIN TAXI RANK (DAVIES STREET) (Origin), RANDFONTEIN STATION MAIN TAXI RANK (Destination) - GPWRDMGWTS0526(1001GT1001G110050407)FROM FORBES STREET TAXI RANK, LOAD, PROCEED INTO FORBES STREET, PROCEED INTO BOTHA STREET, PROCEED UP TO EDWARDS STREET, TURN RIGHT INTO R28, PROCEED TO PEZVALLEY ROAD, DROP OFF, PROCEED TO SEGAETSHO ROAD DROP OFF, PROCEED TO NGQONYELA STREET, DROP OFF, PROCEED TO FOUR-WAY STOP, DROP OFF, PROCEED TO MAIN REEF ROAD IN RANDFONTEIN, TURN LEFT INTO TWEEDE STREET, TURN RIGHT INTO VILLAGE STREET, DROP OFF, PROCEED TO SUTHERLAND STREET, TURN LEFT INTO RANDFONTEIN STATION TAXI RANK, DROP OFF AND LOAD AND RETURN THE SAME ROUTE.
- 7.1.1.7. WESTONARIA MAIN TAXI RANK (DAVIES STREET) (Origin), CARLETONVILLE MAIN TAXI RANK (Destination) -GPWRDMGWTS0528(1000VO10000M10051617)FROM DAVIES STREET TAXI RANK, LOAD, PROCEED INTO ALLEN STREET, TURN RIGHT INTO BOTHA STREET, TURN LEFT INTO LIBANON GOLD MINE PRIVATE ROAD, THEN TURN RIGHT INTO N12 (JOHANNESBURG-POTCHEFSTROOM ROAD), THEN TURN RIGHT INTO R501, PROCEED PASS COROBRICK, DROP OFF, PROCEED TO EAST-DRIEFONTEIN ROAD, DROP OFF, PROCEED TO WEST-DRIEFONTEIN ROAD, DROP OFF, PROCEED TO FOUR WAY STOP, TURN INTO AGNEW STREET, PROCEED OVER RAILWAY LINE INTO AGATE STREET,PROCEED PASS ANNAN ROAD, THEN TURN INTO ONYX AVENUE, THEN TURN LEFT INTO CARLETONVILLE TAXI RANK, DROP OFF AND LOAD. AND BACK SAME ROUTE.
- 7.1.1.8. WESTONARIA MAIN TAXI RANK (DAVIES STREET) (Origin), LIBANON MINE TAXI RANK (Destination) -GPWRDMGWTS0514(1000VO1001GZ00051614)FROM WESTONARIA DAVIES STREET TAXI RANK, LOAD, TURN LEFT INTO PRESIDENT STYN STREET, TURN RIGHT INTO BOTHA STREET WHICH JOINS BRIDGES STREET, THEN PROCEED STRAIGHT TO LIBANON MINE TAXI RANK. DROP OFF AND LOAD. AND RETURN THE SAME ROUTE
- 7.1.1.9. WESTONARIA MAIN TAXI RANK (DAVIES STREET) (Origin), VENTERSPOST AND TOWNSHIP PICK UP POINT NEXT TO POST OFFICE (Destination) - GPWRDMGWTS0520(1001GU1001H100050406)FROM WESTONARIA FORBES RANK, LOAD, TURN LEFT INTO FORBES STREET, THEN LEFT INTO CONDRINGTON STREET, THEN RIGHT OVER THE RAILWAY CROSSING, PROCEED AND TURN LEFT INTO VANDERBIJL STREET, PROCEED STRAIGHT TO VENTERPOST MINE, DROP OFF AND LOAD, THEN PROCEED TO VENTERPOST TOWNSHIP, DROP OFF AND LOAD. AND RETURN THE SAME ROUTE.
- 7.1.1.1 WESTONARIA MAIN TAXI RANK (EDWARD STREET) (Origin), COOKE 3 MINE TAXI RANK (Destination) -GPWRDMGWTS0527(1001GU1001HB10050405)FROM WESTONARIA EDWARD STREET MAIN TAXI RANK, LOAD, TURN RIGHT FORBES STREET, PROCEED AND TURN LEFT INTO VAN REEBIEK STREET, TURN LEFT INTO NEPTUNUS STREET, TURN RIGHT INTO R28, TURN LEFT INTO N12, PROCEED PASS SIMUNYE EXT 4, TURN LEFT INTO COOK SECTION PRIVATE RD, PROCEED ACROSS RAILWAY LINE, PROCEED AND ENTER COOK 3 MINE TAXI RANK, DROP OFF AND LOAD. RETURN THE SAME ROUTE
- 7.1.1.1 WESTONARIA MAIN TAXI RANK (DAVIES STREET) (Origin), KLOOF MINE TAXI RANK (Destination) -GPWRDMGWTS0510(1000VO1001GX00050404)FROM WESTONARIA DAVIES STREET TAXI RANK, LOAD, TURN LEFT INTO PRESIDENT STYN STREET, TURN RIGHT INTO VAN RIEBEECK STREET, TURN RIGHT INTO JAN BLIGNAUT STREET, THEN TURN RIGHT INTO N12 LEADING TO POTCHEFSTROOM, THEN TURN LEFT INTO A PRIVATE ROAD, DROP OFF AND PICK UP, TURN LEFT INTO BURNSKLOOF DRIVE, DROP OFF NEXT TO TOTAL GARAGE, PROCEED AND TURN LEFT INTO WATERKLOOF STREET, PROCEED PASS FOURWAY STOP, TURN RIGHT INTO BLOMSKLOOF DRIVE, PROCEED AND DROP OFF AND PICK UP AT SPAR, PROCEED AND TURN RIGHT INTO BULIERSKLOOF STREET, DROP OFF, PROCEED AND TURN LEFT INTO PROTEA AVENUE, DROP OFF, TURN BACK AT PINE STREET AND RETURN ALONG PROTEA AVENUE, TURN LEFT INTO GLENHARVIE ROAD, PROCEED PASS KLOOF MINE MAIN OFFICES, PROCEED AND TURN LEFT INTO HE KLOOF OLD POST OFFICES, PROCEED AND TURN RIGHT INTO THE MINE MAIN GATE, PROCEED INTO THE MINE TAXI RANK, DROP OFF AND LOAD.RETURN THE SAME ROUTE
- 7.1.1.1 BEKKERSDAL MAIN TAXI RANK KHOMO-EA-HLABA (Origin), WESTERN AREAS MINE MAIN TAXI RANK

(Destination) - GPWRDMGWTS0538(1000VO1001GV00050401)FROM BEKKERSDAL MAIN TAXI RANK, LOAD, TURN LEFT INTO KHOMO-EA-HLABA STREET, TURN LEFT INTO R28, PROCEED PAST SIMUNYE SETTLEMENT, TURN LEFT INTO N12, THEN TURN RIGHT INTO PRIVATE ROAD LEADING TO WESTERN AREAS MINE TAXI RANK, DROP OFF AND LOAD. AND RETURN THE SAME ROUTE

- 7.1.1.1 WESTONARIA MAIN TAXI RANK (DAVIES STREET) (Origin), ELISBURG MINE TAXI RANK (Destination) -GPWRDMGWTS0509(1000VO1001GW00050402)FROM WESTONARIA DAVIES STREET RANK, LOAD, PROCEED INTO PRESIDENT STREET, PROCEED INTO VAN RIEBEECK STREET, PROCEED INTO NEPTUNUS STREET, THEN TURN RIGHT INTO R28, PROCEED PASS FOUR WAY STOP, DROP OFF AND PICK UP ALONG R28, PROCEED INTO R28 ROAD LEADING TO VEREENIGING, THEN TURN RIGHT INTO A PRIVATE ROAD PASSING HILLSHAVEN, DROP OFF AND PICK UP, THEN PROCEED INTO D1520 ROAD, TURN LEFT INTO A PRIVATE ROAD LEADING TO ELISBURG MINE TAXI RANK. DROP OFF AND LOAD AND RETURN THE SAME ROUTE.
- 7.1.1.1 WESTONARIA MAIN TAXI RANK (DAVIES STREET) (Origin), LENASIA & BARA STATION MAIN TAXI RANK (TRADE ROUTE MALL) (Destination) GPWRDMGWTS0522(1000VO1001H300050403)FROM WESTONARIA DAVIES STREET RANK, LOAD, PROCEED INTO PRESIDENT STREET, PROCEED INTO VAN RIEBEECK STREET, PROCEED INTO NEPUTUNUS STREET, TURN RIGHT INTO R28, THEN LEFT INTO N12, PROCEED TO ZUURBEKOM GARAGE, DROP OFF AND LOAD, PROCEED INTO R558, LEADING TO LENASIA, PROCEED OVER THE RAILWAY CROSSING, PROCEED TO TRADE ROUTE MALL MAIN RANK, DROP OFF BACK, RETURN BACK TO N12 LEADING TO JOHANNESBURG, THEN TURN LEFT INTO OLD POTCHEFSTROOM ROAD, PROCEED TO PROTEA GARDEN MALL, DROP OFF, PROCEED TO MOROKA POLICE STATION, DROP OFF ALONG THE ROAD, PROCEED TO PINVILLE, DROP OFF ALONG THE ROAD, PROCEED TO BARAGWANATH TAXI RANK, DROP OFF AND LOAD. AND RETURN THE SAME ROUTE
- 7.1.1.1 WESTONARIA MAIN TAXI RANK (DAVIES STREET) (Origin), LEEUDOORN MINE TAXI RANK (Destination) -GPWRDMGWTS0512(1000VO1001GY00050399)FROM WESTONARIA DAVIES STREET MAIN RANK, LOAD, TURN LEFT INTO PRESIDENT STEIN STREET, PROCEED AND TURN RIGHT INTO VAN BIEBEEK STREET, TURN RIGHT INTO JAN BLIGNAUT ROAD, PROCEED AND JOIN N12 LEADING TO POTCEFSTROOM, THEN TURN LEFT INTO A PRIVATE ROAD, DROP OFF AND LOAD, PROCEED PASS GLENHARVIE, THEN TURN RIGHT INTO A PRIVATE ROAD LEADING TO LEEUDORN MINE TAXI RANK, DROP OFF AND LOAD AND RETURN THE SAME ROUTE
- 7.1.1.1 WESTONARIA MAIN TAXI RANK (DAVIES STREET) (Origin), POORTJIE MAIN TAXI RANK (Destination) -GPWRDMGWTS0515(1000VO1001H000050400)FROM WESTONARIA DAVIES STREET RANK, LOAD, PROCEED INTO PRESIDENT STREET, PROCEED INTO NEPTUNUS STREET, THEN TURN RIGHT INTO R28, PROCEED PASS FOUR WAY STOP, ALONG R28 DROP OFF, PROCEED TO ENGEN GARAGE DROP OFF AND PICK UP, PROCEED TO JACHFONTEIN, DROP OFF AND PICK UP, PROCEED AND TURN LEFT INTO A ROAD LEADING TO POORTJIE MAIN RANK, DROP OFF AND LOAD AND RETURN THE SAME ROUTE
- 7.1.1.1 BEKKERSDAL MAIN TAXI RANK KHOMO-EA-HLABA (Origin), JOHANNESBURG WANDERES MAIN RANK (Destination) - GPWRDMGWTS0524(1000141001H600050394)FROM BEKKERSDAL TAXI RANK, LOAD, PROCEED INTO KHOMO-EA-HLABA STREET, PROCEED PASS BEKKERSDAL WEST CLINIC UNTIL STOP SIGN, TURN RIGHT INTO R28. AT THE FOUR-WAY STOP, TURN LEFT INTO N12, PROCEED PASS ZUURBEKOM GARAGE, DROP OFF AND PICK UP, PROCEED TO LENZ N12 ROBOT, DROP OFF ALONG THE ROAD, PROCEED PASS THE SOWETO TURN-OFF, PROCEED ON N12, TURN LEFT INTO M2 EAST AND THEN TURN INTO RISSIK STREET. TURN RIGHT INTO BREE STREET AND THEN TURN LEFT INTO WANDERERS STREET, PROCEED AND ENTER WANDERES TAXI RANK. DROP OFF AND LOAD AND BACK THE SAME ROUTE.
- 7.1.1.1 BEKKERSDAL MAIN TAXI RANK KHOMO-EA-HLABA (Origin), MACHAENENG TAXI RANK (Destination) -GPWRDMGWTS0547(1000141001H800050395)FROM BEKKERSDAL TAXI RANK, LOAD, TURN LEFT INTO KHOMO-EA-HLABA STREET, PROCEED AND TURN LEFT INTO R28 TO VEREENIGING, PROCEED AND PASS THE JHB-POTCH FOUR-WAY STOP. PROCEED ON R28 AND TURN LEFT INTO GOLDEN HIGHWAY, AND TURN RIGHT INTO EVATON. COLLECT HAWKERS FROM THE FOLLOWING ADDRESS – 293 AVENDAL RD, 276 BATES ROAD, 293 WEST ROAD, 380 AVONDAL ROAD, 277 AVONDAL RD BACK THE SAME ROUTE
- 7.1.1.1 WESTONARIA MAIN TAXI RANK (FORGES STREET) (Origin), RANDFONTEIN STATION MAIN TAXI RANK (Destination) - GPWRDMGWTS0501(1001GT1001G110050397)FROM WESTONARIA FORBES STREET MAIN TAXI RANK, LOAD, PROCEED INTO FORBES STREET, PROCEED INTO BOTHA STREET, PROCEED TO EDWARD STREET, PROCEED INTO R28, DROP-OFF AND LOAD NEXT TO SEGAETSHO ROAD, PROCEED TO NGQONYELA STREET, DROP -OFF AND PICK UP, PROCEED TO FOUR WAYS STOP, DROP OFF, PROCEED TO RANDFONTEIN MAIN REEF ROAD AND THEN TURN LEFT INTO TWEEDE STREET, TURN RIGHT INTO VILLAGE STREET, DROP OFF, PROCEED TO SUTHERLAND STREET, TURN RIGHT INTO RANDFONTEIN STATION MAIN TAXI RANK, DROP 26

OFF AND LOAD. RETURN THE SAME ROUTE

- 7.1.1.2 BEKKERSDAL MAIN TAXI RANK KHOMO-EA-HLABA (Origin), RANDFONTEIN STATION MAIN TAXI RANK (Destination) - GPWRDMGWTS0525(1000141001G110050398)FROM KHOMO-EA-HLABA STREET, LOAD, TURN RIGHT INTO R28 TO RANDFONTEIN, PROCEED TO PELZVALLEY ROAD, DROP OFF AND PICK UP ALONG THE ROAD, PROCEED TO SEGAETSHO ROAD, DROP OFF AND PICK UP, PROCEED TO NGQONYELA STREET, DROP OFF AND PICK UP, PROCEED TO FOUR WAY STOP, DROP OFF, PROCEED TO RANDFONTEIN MAIN REEF ROAD, TURN LEFT INTO TWEEDE STREET, AND TURN RIGHT INTO VILLAGE STREET, DROP OFF, PROCEED TO SUTHERLAND STREET, TURN LEFT AND ENTER RANDFONTEIN STATION MAIN TAXI RANK, DROP OFF AND LOAD AND RETURN SAME ROUTE.
- 7.1.1.2 BEKKERSDAL MAIN TAXI RANK KHOMO-EA-HLABA (Origin), WESTONARIA MAIN TAXI RANK (EDWARD STREET) (Destination) - GPWRDMGWTS0505(1000141001GU00050392)FROM BEKKERSDAL MAIN TAXI RANK, LOAD, TURN RIGHT INTO KHOMO-EA-HLABA STREET, PROCEED AND TURN LEFT INTO R28, PROCEED AND TURN RIGHT INTO VAN DER BEIJL STREET. DROP OFF AND PICK UP, PROCEED TO GRINAKER, DROP OFF AND PICK UP, THEN TURN LEFT TO RAILWAY CROSSING, THEN TURN RIGHT INTO INDUSTRIAL AREA INTO DARFCALL STREET, PROCEED AND TURN LEFT INTO EDWARD AVENUE, PROCEED AND TURN RIGHT INTO THE WESTONARIA EDWARD STREET TAXI RANK. DROP OFF AND LOAD.

RETURN THE SAM EROUTE

ALTERNATIVELY: FROM R28, DROP OFF AT REAKAGA ROAD, PROCEED AND TURN BACK INTO EDWARD STREET, PROCEED ON EDWARD AND DROP OFF ALONG THE ROAD, PROCEED UNTIL YOU EBTER THE WESTONARION EDWARD STREET TAXI RANK

RETURN: TURN RIGHT INTO FORBES STREET, TURN LEFT INTO BOTHA STREET, TURN RIGHT INTO EDWARD STREET, AND PROCEED THROUGH THE SAME ROUTE TO BEKKERSDAL MAIN TAXI RANK.

- 7.1.1.2 BEKKERSDAL MAIN TAXI RANK KHOMO-EA-HLABA (Origin), CARLETONVILLE MAIN TAXI RANK (Destination) -GPWRDMGWTS0529(10001410000M10050393)FROM BEKKERSDAL TAXI RANK ON KHOMO-EA-HLABA STREET, LOAD, TURN LEFT INTO R28, PROCEED PAST SIMUNYE SETTLEMENT UNTIL FOURWAY STOP (JOHANNESBURG-POTCHEFSTROOM). TURN RIGHT INTO N12 WEST, PROCEED AND TURN RIGHT INTO R501, PROCEED TO COROBRICK, DROP OFF, PROCEED TO EAST-DRIEFONTEIN ROAD, DROP OFF, PROCEED TO WEST-DRIEFONTEIN ROAD, DROP OFF, PROCEED TO FOURWAY STOP, TURN RIGHT INTO AGNEW ROAD, PROCEED OVER RAILWAY LINE INTO AGATE STREET, PROCEED PASS ANNAN ROAD, THEN TURN INTO ONXY AVENUE, AND THEN TURN LEFT INTO CARLETONVILLE TAXI RANK, DROP OFF AND LOAD AND BACK THE SAME ROUTE
- 7.1.1.2 BEKKERSDAL MAIN TAXI RANK KHOMO-EA-HLABA (Origin), LERATON HOSPITAL TAXI RANK (Destination) -GPWRDMGWTS0531(1000141001H910050388)FROM BEKKERSDAL MAIN RANK, LOAD, TURN LEFT INTO KHOMO-EA-HLABA STREET, TURN LEFT INTO PANYA-PANYA STREET, PROCEED TO THE NORTH WEST EXIT, TURN RIGHT INTO THE ROAD BETWEEN R28 & R558, THEN STRAIGHT AND TURN LEFT INTO R559. THEN STRAIGHT AND PASS A FOURWAY STOP, AND LEFT INTO LERATONG HOSPITAL MAIN TAXI RANK, DROP OFF AND LOAD. AND RETURN SAME ROUTE
- 7.1.1.2 BEKKERSDAL MAIN TAXI RANK KHOMO-EA-HLABA (Origin), COOKE 1, 2,3 & DOORNKOP MINE TAXI RANK (Destination) - GPWRDMGWTS0530(1000141001HA10050389)FROM BEKKERSDAL MAIN RANK, LOAD, TURN LEFT INTO KHOMO-EA-HLABA STREET, TURN LEFT INTO PANYA-PANYA STREET, THEN PROCEED TOWARDS THE NORTH-WEST, EXIT INTO THE ROAD BETWEEN R28 & R559, THEN TURN RIGHT INTO COOKE 2 MINE RANK, DROP OFF AND LOAD, PROCEED TO COOKE 3 MINE RANK, DROP OFF AND LOAD,PROCEED TO COOKE 1 MINE RANK, DROP OFF AND LOAD,RETURN BACK TO R559, PROCEED AND TURN LEFT INTO R558, PROCEED AND RETURN THE SAME ROUTE TO BEKKERSDAL
- 7.1.1.2 BEKKERSDAL MAIN TAXI RANK KHOMO-EA-HLABA (Origin), LENASIA & BARA MAIN TAXI RANK (STATRADE ROUTE MALL) (Destination) - GPWRDMGWTS0521(1000141001H200050390)FROM BEKKERSDAL MAIN RANK, RIGHT INTO KHOMO-EA-HLABA STREET, LOAD, THEN TURN LEFT INTO R28, THEN TURN LEFT INTO N12 LEADING TO JOHANNESBURG, THEN TURN RIGHT INTO R558 LEADING TO LENASIA, THEN TURN LEFT AND PROCEED OVER THE RAILWAY CROSSING, PROCEED TO MAIN RANK TRADE ROUTE MALL, DROP OFF, THEN BACK TO N12 LEADING TO JOHANNESBURG, THEN TURN LEFT INTO OLD POTCHEFSTROOM ROAD, STRAIGHT, PASS PROTEA GARDENS MALL, DROP OFF, PROCEED TO MOROKA POLICE STATION, DROP OFF ALONG THE ROAD, PROCEED TO PIMVILLE, DROP OFF, PROCEED TO BARAGWANATH TAXI RANK, DROP OFF AND LOAD AND RETURN THE SAME ROUTE.

- 7.1.1.2 BEKKERSDAL MAIN TAXI RANK KHOMO-EA-HLABA (Origin), WESTERN AREAS MINE MAIN TAXI RANK (Destination) - GPWRDMGWTS0517(1000141001GV00050391)FROM BEKKERSDAL MAIN RANK KHOMO-EA-HLABA STREET, LOAD,TURN LEFT INTO R28 PROCEED, PROCEED PAST SIMUNYE SETTLEMENT, PROCEED TO FOUR WAY STOP, DROP OFF AND LOAD THEN TURN LEFT INTO N12, THEN TURN RIGHT INTO A PRIVATE ROAD LEADING STRAIGHT TO WESTERN AREAS MINE TAXI RANK, DROP OFF AND LOAD AND RETURN THE SAME ROUTE
- 7.1.1.2 BEKKERSDAL MAIN TAXI RANK KHOMO-EA-HLABA (Origin), ELISBURG MINE TAXI RANK (Destination) -GPWRDMGWTS0537(1000141001GW00050386)FROM BEKKERSDAL MAIN RANK, LOAD, TURN LEFT INTO KHOMO-EA-HLABA STREET, PROCEED AND TURN LEFT INTO R28, TURN RIGHT INTO N12, PROCEED STRAIGHT UNTIL TURNING RIGHT INTO ROAD PASSING HILLSHAVEN, TURN LEFT INTO ROAD LEADING TO ELISBURG MINE TAXI RANK, DROP OFF AND LOAD AND RETURN BACK TO BEKKERSDAL PASS WESTONARIA
- 7.1.1.2 BEKKERSDAL MAIN TAXI RANK KHOMO-EA-HLABA (Origin), VENTERSPOST AND TOWNSHIP PICK UP POINT NEXT TO POST OFFICE (Destination) - GPWRDMGWTS0532(1000141001H100050387)FROM BEKKERSDAL MAIN RANK, LOAD, TURN LEFT INTO KHOMO-EA-HLABA STREET, PROCEED STRAIGHT AND PASS THE R28, TURN RIGHT INTO A ROAD LEADING TO VENTERSPOST, PROCEED AND DROP OFF AT STOP SIGN, TURN RIGHT INTO VENTERSPOST PRIVATE ROAD, PROCEED AND ENTER VENTERSPOST TOWNSHIP TEMPORARY TAXI RANK NEXT TO POST OFFICE, DROP OFF AND LOAD. RETURN BACK THE SAME ROUTE
- 7.1.1.2 BEKKERSDAL MAIN TAXI RANK KHOMO-EA-HLABA (Origin), KLOOF MINE TAXI RANK (Destination) -GWRDMGWTS0536(1000141001GX00050384)FROM BEKKERSDAL MAIN RANK, LOAD, TURN LEFT INTO KHOMO-EA-HLABA STREET, PROCEED AND TURN LEFT INTO R28, TURN RIGHT INTO N12, THEN TURN LEFT INTO ROAD PASSING GLENHARVIE, THEN TURN LEFT INTO PRIVATE ROAD LEADING STRAIGHT TO KLOOF MINE TAXI RANK, DROP OFF AND LOAD AND RETURN BACK SAME ROUTE
- 7.1.1.3 BEKKERSDAL MAIN TAXI RANK KHOMO-EA-HLABA (Origin), CARLETONVILLE MAIN TAXI RANK (Destination) -GPWRDMGWTS0535(10001410000M10050385)FROM BEKKERSDAL MAIN RANK, LOAD, TURN LEFT INTO KHOMO-EA-HLABA STREET, PROCEED AND TURN LEFT INTO R28, PROCEED TILL FOUR-WAY STOP (JHB-POTCH), TURN RIGHT INTO N12 WEST, PROCEED AND TURN RIGHT INTO R501, PROCEED UNTIL FOUR-WAY STOP, TURN RIGHT INTO ADNEW STREET, PROCEED OVER RAILWAY LINE INTO AGATE STREET, PROCEED ACROSS ANNAN ROAD, PROCEED INTO ONXY AVENUE, THEN TURN LEFT INTO CARLETONVILLE TAXI RANK, DROP OFF AND LOAD AND BACK THE SAME ROUTE
- 7.1.1.3 BEKKERSDAL MAIN TAXI RANK KHOMO-EA-HLABA (Origin), LEEUDOORN MINE TAXI RANK (Destination) -GPWRDMGWTS0533(1000141001GY00050382)FROM BEKKERSDAL MAIN RANK, LOAD, TURN LEFT INTO KHOMO-EA-HLABA STREET, PROCEED AND TURN LEFT INTO R28, THEN TURN RIGHT INTO N12, TURN LEFT INTO PRIVATE ROAD PASSING GLENHARVIE, THEN TURN RIGHT INTO LEEUDORN MINE TAXI RANK, DROP OFF AND LOAD. AND RETURN SAME ROUTE
- 7.1.1.3 BEKKERSDAL MAIN TAXI RANK KHOMO-EA-HLABA (Origin), LIBANON MINE TAXI RANK (Destination) -GPWRDMGWTS0534(1000141001GZ00050383)FROM BEKEKRSDAL MAIN RANK, LOAD, TURN LEFT INTO KHOMO-EA-HLABA STREET, PROCEED AND TURN LEFT INTO R28, TURN RIGHT INTO VANDERBIJL STREET, TURN LEFT AND PROCEED OVER RAILWAY LINE, TURN RIGHT INTO BRIDGES STREET, THEN PROCEED STRAIGHT TO LIBANON MINE TAXI RANK, DROP OFF AND LOAD RETURN USING SAME ROUTE BACK TO BEKKERSDAL
- 7.1.1.3 BEKKERSDAL MAIN TAXI RANK KHOMO-EA-HLABA (Origin), POORTJIE MAIN TAXI RANK (Destination) -GPWRDMGWTS0516(1000141001H000050380)FROM BEKKERSDAL MAIN RANK KHOMO-EA-HLABA STREET, LOAD, TURN LEFT INTO R28, PROCEED PAST SIMUNYE SETTLEMENT, PROCEED PASS FOUR WAY STOP, PROCEED ALONG R28 TO ENGEN GARAGE, DROP OFF AND PICK UP, THEN PROCEED STRAIGHT ALONG A ROAD LEADING TO VEREENIGING THEN TURN LEFT INTO A ROAD LEADING TO POORTJIE TAXI RANK, DROP OFF AND LOAD AND RETURN THE SAME ROUTE.
- 7.1.1.3 WESTONARIA MAIN TAXI RANK (DAVIES STREET) (Origin), WESTERN AREAS MINE MAIN TAXI RANK (Destination) - GPWRDMGWTS0508(1000141001GV00050381)FROM WESTONARIA DAVIES STREET RANK, LOAD, PROCEED INTO PRESIDENT STREET, PROCEED INTO VAN RIEBECK STREET, PROCEED INTO NEPTUNUS STREET, THEN TURN RIGHT INTO R28, PROCEED AND TURN LEFT INTO N12, THEN TURN RIGHT INTO A PRIVATE ROAD LEADING STRAIGHT TO WESTERN AREAS MINE TAXI RANK, DROP OFF AND LOAD AND RETURN THE SAME ROUTE.

3) 1221 SIMUNYE EXT 5, WESTONARIA,

Gazette Number: WR30 (18 Apr 2012)

TRANSPORT SERVICES

5) 1 x 15 (Seating)

WESTONARIA, 1779 GREATER WESTONARIA

- 1) AOGPGP0110019 2) S.E LANGA 5211225669082 3
- 4) not available New OL
- 6)
- 7.1.) Proposed List of Routes
- 7.1.1.) Minibus taxi-type service
- 7.1.1.1. BEKKERSDAL MAIN TAXI RANK KHOMO-EA-HLABA (Origin), POORTJIE MAIN TAXI RANK (Destination) -GPWRDMGWTS0516(1000141001H000050380)FROM BEKKERSDAL MAIN RANK KHOMO-EA-HLABA STREET, LOAD, TURN LEFT INTO R28, PROCEED PAST SIMUNYE SETTLEMENT, PROCEED PAST SOUR WAY STOP, DEDCEED ALONG R28 TO ENGEN GARGE DROP OF AND PICK UP, THEN PROCEED STRAIGHT ALONG (
 - PROCEED ALONG R28 TO ENGEN GARAGE, DROP OFF AND PICK UP, THEN PROCEED STRAIGHT ALONG A ROAD LEADING TO VEREENIGING THEN TURN LEFT INTO A ROAD LEADING TO POORTJIE TAXI RANK, DROP OFF AND LOAD AND RETURN THE SAME ROUTE.
- 7.1.1.2. BEKKERSDAL MAIN TAXI RANK KHOMO-EA-HLABA (Origin), LIBANON MINE TAXI RANK (Destination) -GPWRDMGWTS0513(1001H51001GZ00050376)FROM BEKEKRSDAL MAIN RANK, LOAD, TURN LEFT INTO KHOMO-EA-HLABA STREET, PROCEED TO R28 ROAD,TURN LEFT INTO R28, TURN RIGHT INTO VANDERBIJL STREET, TURN LEFT AND PROCEED OVER THE RAIL-WAY CROSSING,THEN TURN RIGHT AND LEFT THEN PROCEED STRAIGHT AND TURN RIGHT INTO BRIDGES STREET, PROCEED STRAIGHT TO LIBANON MINE TAXI RANK, DROP OFF AND LOAD RETURN USING SAME ROUTE BACK TO BEKKERSDAL
- 7.1.1.3. WESTONARIA MAIN TAXI RANK (DAVIES STREET) (Origin), WESTERN AREAS MINE MAIN TAXI RANK (Destination) - GPWRDMGWTS0508(1000141001GV00050381)FROM WESTONARIA DAVIES STREET RANK, LOAD, PROCEED INTO PRESIDENT STREET, PROCEED INTO VAN RIEBECK STREET, PROCEED INTO NEPTUNUS STREET, THEN TURN RIGHT INTO R28, PROCEED AND TURN LEFT INTO N12, THEN TURN RIGHT INTO A PRIVATE ROAD LEADING STRAIGHT TO WESTERN AREAS MINE TAXI RANK, DROP OFF AND LOAD AND RETURN THE SAME ROUTE.
- 7.1.1.4. BEKKERSDAL MAIN TAXI RANK KHOMO-EA-HLABA (Origin), LEEUDOORN MINE TAXI RANK (Destination) -GPWRDMGWTS0533(1000141001GY00050382)FROM BEKKERSDAL MAIN RANK, LOAD, TURN LEFT INTO KHOMO-EA-HLABA STREET, PROCEED AND TURN LEFT INTO R28, THEN TURN RIGHT INTO N12, TURN LEFT INTO PRIVATE ROAD PASSING GLENHARVIE, THEN TURN RIGHT INTO LEEUDORN MINE TAXI RANK, DROP OFF AND LOAD. AND RETURN SAME ROUTE
- 7.1.1.5. BEKKERSDAL MAIN TAXI RANK KHOMO-EA-HLABA (Origin), LIBANON MINE TAXI RANK (Destination) -GPWRDMGWTS0534(1000141001GZ00050383)FROM BEKEKRSDAL MAIN RANK, LOAD, TURN LEFT INTO KHOMO-EA-HLABA STREET, PROCEED AND TURN LEFT INTO R28, TURN RIGHT INTO VANDERBIJL STREET, TURN LEFT AND PROCEED OVER RAILWAY LINE, TURN RIGHT INTO BRIDGES STREET, THEN PROCEED STRAIGHT TO LIBANON MINE TAXI RANK, DROP OFF AND LOAD RETURN USING SAME ROUTE BACK TO BEKKERSDAL
- 7.1.1.6. BEKKERSDAL MAIN TAXI RANK KHOMO-EA-HLABA (Origin), KLOOF MINE TAXI RANK (Destination) -GWRDMGWTS0536(1000141001GX00050384)FROM BEKKERSDAL MAIN RANK, LOAD, TURN LEFT INTO KHOMO-EA-HLABA STREET, PROCEED AND TURN LEFT INTO R28, TURN RIGHT INTO N12, THEN TURN LEFT INTO ROAD PASSING GLENHARVIE, THEN TURN LEFT INTO PRIVATE ROAD LEADING STRAIGHT TO KLOOF MINE TAXI RANK, DROP OFF AND LOAD AND RETURN BACK SAME ROUTE
- 7.1.1.7. BEKKERSDAL MAIN TAXI RANK KHOMO-EA-HLABA (Origin), CARLETONVILLE MAIN TAXI RANK (Destination) -GPWRDMGWTS0535(10001410000M10050385)FROM BEKKERSDAL MAIN RANK, LOAD, TURN LEFT INTO KHOMO-EA-HLABA STREET, PROCEED AND TURN LEFT INTO R28, PROCEED TILL FOUR-WAY STOP (JHB-POTCH), TURN RIGHT INTO N12 WEST, PROCEED AND TURN RIGHT INTO R501, PROCEED UNTIL FOUR-WAY STOP, TURN RIGHT INTO ADNEW STREET, PROCEED OVER RAILWAY LINE INTO AGATE STREET, PROCEED ACROSS ANNAN ROAD, PROCEED INTO ONXY AVENUE, THEN TURN LEFT INTO CARLETONVILLE TAXI RANK, DROP OFF AND LOAD AND BACK THE SAME ROUTE
- 7.1.1.8. BEKKERSDAL MAIN TAXI RANK KHOMO-EA-HLABA (Origin), ELISBURG MINE TAXI RANK (Destination) -GPWRDMGWTS0537(1000141001GW00050386)FROM BEKKERSDAL MAIN RANK, LOAD, TURN LEFT INTO KHOMO-EA-HLABA STREET, PROCEED AND TURN LEFT INTO R28,TURN RIGHT INTO N12, PROCEED STRAIGHT UNTIL TURNING RIGHT INTO ROAD PASSING HILLSHAVEN, TURN LEFT INTO ROAD LEADING TO ELISBURG

MINE TAXI RANK, DROP OFF AND LOAD AND RETURN BACK TO BEKKERSDAL PASS WESTONARIA

- 7.1.1.9. BEKKERSDAL MAIN TAXI RANK KHOMO-EA-HLABA (Origin), VENTERSPOST AND TOWNSHIP PICK UP POINT NEXT TO POST OFFICE (Destination) - GPWRDMGWTS0532(1000141001H100050387)FROM BEKKERSDAL MAIN RANK, LOAD, TURN LEFT INTO KHOMO-EA-HLABA STREET, PROCEED STRAIGHT AND PASS THE R28, TURN RIGHT INTO A ROAD LEADING TO VENTERSPOST, PROCEED AND DROP OFF AT STOP SIGN, TURN RIGHT INTO VENTERSPOST PRIVATE ROAD, PROCEED AND ENTER VENTERSPOST TOWNSHIP TEMPORARY TAXI RANK NEXT TO POST OFFICE, DROP OFF AND LOAD. RETURN BACK THE SAME ROUTE
- 7.1.1.1 BEKKERSDAL MAIN TAXI RANK KHOMO-EA-HLABA (Origin), LERATON HOSPITAL TAXI RANK (Destination) -GPWRDMGWTS0531(1000141001H910050388)FROM BEKKERSDAL MAIN RANK, LOAD, TURN LEFT INTO KHOMO-EA-HLABA STREET, TURN LEFT INTO PANYA-PANYA STREET, PROCEED TO THE NORTH WEST EXIT, TURN RIGHT INTO THE ROAD BETWEEN R28 & R558, THEN STRAIGHT AND TURN LEFT INTO R559. THEN STRAIGHT AND PASS A FOURWAY STOP, AND LEFT INTO LERATONG HOSPITAL MAIN TAXI RANK, DROP OFF AND LOAD. AND RETURN SAME ROUTE
- 7.1.1.1 BEKKERSDAL MAIN TAXI RANK KHOMO-EA-HLABA (Origin), COOKE 1, 2,3 & DOORNKOP MINE TAXI RANK (Destination) - GPWRDMGWTS0530(1000141001HA10050389)FROM BEKKERSDAL MAIN RANK, LOAD, TURN LEFT INTO KHOMO-EA-HLABA STREET, TURN LEFT INTO PANYA-PANYA STREET, THEN PROCEED TOWARDS THE NORTH-WEST, EXIT INTO THE ROAD BETWEEN R28 & R559, THEN TURN RIGHT INTO COOKE 2 MINE RANK, DROP OFF AND LOAD, PROCEED TO COOKE 3 MINE RANK, DROP OFF AND LOAD,PROCEED TO COOKE 1 MINE RANK, DROP OFF AND LOAD,RETURN BACK TO R559, PROCEED AND TURN LEFT INTO R558, PROCEED AND RETURN THE SAME ROUTE TO BEKKERSDAL
- 7.1.1.1 BEKKERSDAL MAIN TAXI RANK KHOMO-EA-HLABA (Origin), LENASIA & BARA MAIN TAXI RANK (STATRADE ROUTE MALL) (Destination) - GPWRDMGWTS0521(1000141001H200050390)FROM BEKKERSDAL MAIN RANK, RIGHT INTO KHOMO-EA-HLABA STREET, LOAD, THEN TURN LEFT INTO R28, THEN TURN LEFT INTO N12 LEADING TO JOHANNESBURG, THEN TURN RIGHT INTO R558 LEADING TO LENASIA, THEN TURN LEFT AND PROCEED OVER THE RAILWAY CROSSING, PROCEED TO MAIN RANK TRADE ROUTE MALL, DROP OFF, THEN BACK TO N12 LEADING TO JOHANNESBURG, THEN TURN LEFT INTO OLD POTCHEFSTROOM ROAD, STRAIGHT, PASS PROTEA GARDENS MALL, DROP OFF, PROCEED TO MOROKA POLICE STATION, DROP OFF ALONG THE ROAD, PROCEED TO PIMVILLE, DROP OFF, PROCEED TO BARAGWANATH TAXI RANK, DROP OFF AND LOAD AND RETURN THE SAME ROUTE.
- 7.1.1.1 BEKKERSDAL MAIN TAXI RANK KHOMO-EA-HLABA (Origin), WESTERN AREAS MINE MAIN TAXI RANK (Destination) - GPWRDMGWTS0517(1000141001GV00050391)FROM BEKKERSDAL MAIN RANK KHOMO-EA-HLABA STREET, LOAD,TURN LEFT INTO R28 PROCEED, PROCEED PAST SIMUNYE SETTLEMENT, PROCEED TO FOUR WAY STOP, DROP OFF AND LOAD THEN TURN LEFT INTO N12, THEN TURN RIGHT INTO A PRIVATE ROAD LEADING STRAIGHT TO WESTERN AREAS MINE TAXI RANK, DROP OFF AND LOAD AND RETURN THE SAME ROUTE
- 7.1.1.1 BEKKERSDAL MAIN TAXI RANK KHOMO-EA-HLABA (Origin), WESTONARIA MAIN TAXI RANK (EDWARD STREET) (Destination) - GPWRDMGWTS0505(1000141001GU00050392)FROM BEKKERSDAL MAIN TAXI RANK, LOAD, TURN RIGHT INTO KHOMO-EA-HLABA STREET, PROCEED AND TURN LEFT INTO R28, PROCEED AND TURN RIGHT INTO VAN DER BEIJL STREET. DROP OFF AND PICK UP, PROCEED TO GRINAKER, DROP OFF AND PICK UP, THEN TURN LEFT TO RAILWAY CROSSING, THEN TURN RIGHT INTO INDUSTRIAL AREA INTO DARFCALL STREET, PROCEED AND TURN LEFT INTO EDWARD AVENUE, PROCEED AND TURN RIGHT INTO THE WESTONARIA EDWARD STREET TAXI RANK. DROP OFF AND LOAD.

RETURN THE SAM EROUTE

ALTERNATIVELY: FROM R28, DROP OFF AT REAKAGA ROAD, PROCEED AND TURN BACK INTO EDWARD STREET, PROCEED ON EDWARD AND DROP OFF ALONG THE ROAD, PROCEED UNTIL YOU EBTER THE WESTONARION EDWARD STREET TAXI RANK

RETURN: TURN RIGHT INTO FORBES STREET, TURN LEFT INTO BOTHA STREET, TURN RIGHT INTO EDWARD STREET, AND PROCEED THROUGH THE SAME ROUTE TO BEKKERSDAL MAIN TAXI RANK.

7.1.1.1 BEKKERSDAL MAIN TAXI RANK KHOMO-EA-HLABA (Origin), CARLETONVILLE MAIN TAXI RANK (Destination) -GPWRDMGWTS0529(10001410000M10050393)FROM BEKKERSDAL TAXI RANK ON KHOMO-EA-HLABA STREET, LOAD, TURN LEFT INTO R28, PROCEED PAST SIMUNYE SETTLEMENT UNTIL FOURWAY STOP (JOHANNESBURG-POTCHEFSTROOM). TURN RIGHT INTO N12 WEST, PROCEED AND TURN RIGHT INTO R501, PROCEED TO COROBRICK, DROP OFF, PROCEED TO EAST-DRIEFONTEIN ROAD, DROP OFF, PROCEED TO WEST-DRIEFONTEIN ROAD, DROP OFF, PROCEED TO FOURWAY STOP, TURN RIGHT INTO AGNEW ROAD, PROCEED OVER RAILWAY LINE INTO AGATE STREET, PROCEED PASS ANNAN ROAD, THEN TURN INTO ONXY AVENUE, AND THEN TURN LEFT INTO CARLETONVILLE TAXI RANK, DROP OFF AND LOAD AND BACK THE SAME ROUTE

- 7.1.1.1 BEKKERSDAL MAIN TAXI RANK KHOMO-EA-HLABA (Origin), JOHANNESBURG WANDERES MAIN RANK (Destination) - GPWRDMGWTS0524(1000141001H600050394)FROM BEKKERSDAL TAXI RANK, LOAD, PROCEED INTO KHOMO-EA-HLABA STREET, PROCEED PASS BEKKERSDAL WEST CLINIC UNTIL STOP SIGN, TURN RIGHT INTO R28. AT THE FOUR-WAY STOP, TURN LEFT INTO N12, PROCEED PASS ZUURBEKOM GARAGE, DROP OFF AND PICK UP, PROCEED TO LENZ N12 ROBOT, DROP OFF ALONG THE ROAD, PROCEED PASS THE SOWETO TURN-OFF, PROCEED ON N12, TURN LEFT INTO M2 EAST AND THEN TURN INTO RISSIK STREET. TURN RIGHT INTO BREE STREET AND THEN TURN LEFT INTO WANDERERS STREET, PROCEED AND ENTER WANDERES TAXI RANK. DROP OFF AND LOAD AND BACK THE SAME ROUTE.
- 7.1.1.1 BEKKERSDAL MAIN TAXI RANK KHOMO-EA-HLABA (Origin), MACHAENENG TAXI RANK (Destination) -GPWRDMGWTS0547(1000141001H800050395)FROM BEKKERSDAL TAXI RANK, LOAD, TURN LEFT INTO KHOMO-EA-HLABA STREET, PROCEED AND TURN LEFT INTO R28 TO VEREENIGING, PROCEED AND PASS THE JHB-POTCH FOUR-WAY STOP. PROCEED ON R28 AND TURN LEFT INTO GOLDEN HIGHWAY, AND TURN RIGHT INTO EVATON. COLLECT HAWKERS FROM THE FOLLOWING ADDRESS – 293 AVENDAL RD, 276 BATES ROAD, 293 WEST ROAD, 380 AVONDAL ROAD, 277 AVONDAL RD BACK THE SAME ROUTE
- 7.1.1.1 WESTONARIA MAIN TAXI RANK (FORGES STREET) (Origin), RANDFONTEIN STATION MAIN TAXI RANK (Destination) - GPWRDMGWTS0501(1001GT1001G110050397)FROM WESTONARIA FORBES STREET MAIN TAXI RANK, LOAD, PROCEED INTO FORBES STREET, PROCEED INTO BOTHA STREET, PROCEED TO EDWARD STREET, PROCEED INTO R28, DROP-OFF AND LOAD NEXT TO SEGAETSHO ROAD, PROCEED TO NGQONYELA STREET, DROP -OFF AND PICK UP, PROCEED TO FOUR WAYS STOP, DROP OFF, PROCEED TO RANDFONTEIN MAIN REEF ROAD AND THEN TURN LEFT INTO TWEEDE STREET, TURN RIGHT INTO VILLAGE STREET, DROP OFF, PROCEED TO SUTHERLAND STREET, TURN RIGHT INTO RANDFONTEIN STATION MAIN TAXI RANK, DROP OFF AND LOAD. RETURN THE SAME ROUTE
- 7.1.1.1 BEKKERSDAL MAIN TAXI RANK KHOMO-EA-HLABA (Origin), RANDFONTEIN STATION MAIN TAXI RANK (Destination) - GPWRDMGWTS0525(1000141001G110050398)FROM KHOMO-EA-HLABA STREET, LOAD, TURN RIGHT INTO R28 TO RANDFONTEIN, PROCEED TO PELZVALLEY ROAD, DROP OFF AND PICK UP ALONG THE ROAD, PROCEED TO SEGAETSHO ROAD, DROP OFF AND PICK UP, PROCEED TO NGQONYELA STREET, DROP OFF AND PICK UP, PROCEED TO FOUR WAY STOP, DROP OFF, PROCEED TO RANDFONTEIN MAIN REEF ROAD, TURN LEFT INTO TWEEDE STREET, AND TURN RIGHT INTO VILLAGE STREET, DROP OFF, PROCEED TO SUTHERLAND STREET, TURN LEFT AND ENTER RANDFONTEIN STATION MAIN TAXI RANK, DROP OFF AND LOAD AND RETURN SAME ROUTE.
- 7.1.1.2 WESTONARIA MAIN TAXI RANK (DAVIES STREET) (Origin), LEEUDOORN MINE TAXI RANK (Destination) -GPWRDMGWTS0512(1000VO1001GY00050399)FROM WESTONARIA DAVIES STREET MAIN RANK, LOAD, TURN LEFT INTO PRESIDENT STEIN STREET, PROCEED AND TURN RIGHT INTO VAN BIEBEEK STREET, TURN RIGHT INTO JAN BLIGNAUT ROAD, PROCEED AND JOIN N12 LEADING TO POTCEFSTROOM, THEN TURN LEFT INTO A PRIVATE ROAD, DROP OFF AND LOAD, PROCEED PASS GLENHARVIE, THEN TURN RIGHT INTO A PRIVATE ROAD LEADING TO LEEUDORN MINE TAXI RANK, DROP OFF AND LOAD AND RETURN THE SAME ROUTE
- 7.1.1.2 WESTONARIA MAIN TAXI RANK (DAVIES STREET) (Origin), POORTJIE MAIN TAXI RANK (Destination) -GPWRDMGWTS0515(1000VO1001H000050400)FROM WESTONARIA DAVIES STREET RANK, LOAD, PROCEED INTO PRESIDENT STREET, PROCEED INTO NEPTUNUS STREET, THEN TURN RIGHT INTO R28, PROCEED PASS FOUR WAY STOP, ALONG R28 DROP OFF, PROCEED TO ENGEN GARAGE DROP OFF AND PICK UP, PROCEED TO JACHFONTEIN, DROP OFF AND PICK UP, PROCEED AND TURN LEFT INTO A ROAD LEADING TO POORTJIE MAIN RANK, DROP OFF AND LOAD AND RETURN THE SAME ROUTE
- 7.1.1.2 BEKKERSDAL MAIN TAXI RANK KHOMO-EA-HLABA (Origin), WESTERN AREAS MINE MAIN TAXI RANK (Destination) - GPWRDMGWTS0538(1000VO1001GV00050401)FROM BEKKERSDAL MAIN TAXI RANK, LOAD, TURN LEFT INTO KHOMO-EA-HLABA STREET, TURN LEFT INTO R28, PROCEED PAST SIMUNYE SETTLEMENT, TURN LEFT INTO N12, THEN TURN RIGHT INTO PRIVATE ROAD LEADING TO WESTERN AREAS MINE TAXI RANK, DROP OFF AND LOAD. AND RETURN THE SAME ROUTE
- 7.1.1.2 WESTONARIA MAIN TAXI RANK (DAVIES STREET) (Origin), ELISBURG MINE TAXI RANK (Destination) -GPWRDMGWTS0509(1000VO1001GW00050402)FROM WESTONARIA DAVIES STREET RANK, LOAD, PROCEED

INTO PRESIDENT STREET, PROCEED INTO VAN RIEBEECK STREET, PROCEED INTO NEPTUNUS STREET, THEN TURN RIGHT INTO R28, PROCEED PASS FOUR WAY STOP, DROP OFF AND PICK UP ALONG R28, PROCEED INTO R28 ROAD LEADING TO VEREENIGING, THEN TURN RIGHT INTO A PRIVATE ROAD PASSING HILLSHAVEN, DROP OFF AND PICK UP, THEN PROCEED INTO D1520 ROAD, TURN LEFT INTO A PRIVATE ROAD LEADING TO ELISBURG MINE TAXI RANK. DROP OFF AND LOAD AND RETURN THE SAME ROUTE.

7.1.1.2 WESTONARIA MAIN TAXI RANK (DAVIES STREET) (Origin), LENASIA & BARA STATION MAIN TAXI RANK (TRADE ROUTE MALL) (Destination) - GPWRDMGWTS0522(1000VO1001H300050403)FROM WESTONARIA DAVIES STREET RANK, LOAD, PROCEED INTO PRESIDENT STREET, PROCEED INTO VAN RIEBEECK STREET, PROCEED INTO NEPUTUNUS STREET, TURN RIGHT INTO R28, THEN LEFT INTO N12, PROCEED TO ZUURBEKOM GARAGE, DROP OFF AND LOAD, PROCEED INTO R558, LEADING TO LENASIA, PROCEED OVER THE RAILWAY CROSSING, PROCEED TO TRADE ROUTE MALL MAIN RANK, DROP OFF BACK, RETURN BACK TO N12 LEADING TO JOHANNESBURG, THEN TURN LEFT INTO OLD POTCHEFSTROOM ROAD, PROCEED TO PROTEA GARDEN MALL, DROP OFF, PROCEED TO MOROKA POLICE STATION, DROP OFF ALONG THE ROAD, PROCEED TO PIMVILLE, DROP OFF ALONG THE ROAD, PROCEED TO BARAGWANATH TAXI RANK, DROP OFF AND LOAD.

AND RETURN THE SAME ROUTE

- 7.1.1.2 WESTONARIA MAIN TAXI RANK (DAVIES STREET) (Origin), KLOOF MINE TAXI RANK (Destination) -GPWRDMGWTS0510(1000VO1001GX00050404)FROM WESTONARIA DAVIES STREET TAXI RANK, LOAD, TURN LEFT INTO PRESIDENT STYN STREET, TURN RIGHT INTO VAN RIEBEECK STREET, TURN RIGHT INTO JAN BLIGNAUT STREET, THEN TURN RIGHT INTO N12 LEADING TO POTCHEFSTROOM, THEN TURN LEFT INTO A PRIVATE ROAD, DROP OFF AND PICK UP, TURN LEFT INTO BURNSKLOOF DRIVE, DROP OFF NEXT TO TOTAL GARAGE, PROCEED AND TURN LEFT INTO WATERKLOOF STREET, PROCEED PASS FOURWAY STOP, TURN RIGHT INTO BLOMSKLOOF DRIVE, PROCEED AND DROP OFF AND PICK UP AT SPAR, PROCEED AND TURN RIGHT INTO BUILLIERSKLOOF STREET, DROP OFF, PROCEED AND TURN LEFT INTO PROTEA AVENUE, DROP OFF, TURN BACK AT PINE STREET AND RETURN ALONG PROTEA AVENUE, TURN LEFT INTO GLENHARVIE ROAD, PROCEED PASS KLOOF MINE MAIN OFFICES, PROCEED AND TURN LEFT INTO THE KLOOF OLD POST OFFICES, PROCEED AND TURN RIGHT INTO THE MINE MAIN GATE, PROCEED INTO THE MINE TAXI RANK, DROP OFF AND LOAD.RETURN THE SAME ROUTE
- 7.1.1.2 WESTONARIA MAIN TAXI RANK (EDWARD STREET) (Origin), COOKE 3 MINE TAXI RANK (Destination) -GPWRDMGWTS0527(1001GU1001HB10050405)FROM WESTONARIA EDWARD STREET MAIN TAXI RANK, LOAD, TURN RIGHT FORBES STREET, PROCEED AND TURN LEFT INTO VAN REEBIEK STREET, TURN LEFT INTO NEPTUNUS STREET, TURN RIGHT INTO R28, TURN LEFT INTO N12, PROCEED PASS SIMUNYE EXT 4, TURN LEFT INTO COOK SECTION PRIVATE RD, PROCEED ACROSS RAILWAY LINE, PROCEED AND ENTER COOK 3 MINE TAXI RANK, DROP OFF AND LOAD. RETURN THE SAME ROUTE
- 7.1.1.2 WESTONARIA MAIN TAXI RANK (DAVIES STREET) (Origin), VENTERSPOST AND TOWNSHIP PICK UP POINT NEXT TO POST OFFICE (Destination) - GPWRDMGWTS0520(1001GU1001H100050406)FROM WESTONARIA FORBES RANK, LOAD, TURN LEFT INTO FORBES STREET, THEN LEFT INTO CONDRINGTON STREET, THEN RIGHT OVER THE RAILWAY CROSSING, PROCEED AND TURN LEFT INTO VANDERBIJL STREET, PROCEED STRAIGHT TO VENTERPOST MINE, DROP OFF AND LOAD, THEN PROCEED TO VENTERPOST TOWNSHIP, DROP OFF AND LOAD. AND RETURN THE SAME ROUTE.
- 7.1.1.2 WESTONARIA MAIN TAXI RANK (DAVIES STREET) (Origin), RANDFONTEIN STATION MAIN TAXI RANK (Destination) - GPWRDMGWTS0526(1001GT1001G110050407)FROM FORBES STREET TAXI RANK, LOAD, PROCEED INTO FORBES STREET, PROCEED INTO BOTHA STREET, PROCEED UP TO EDWARDS STREET, TURN RIGHT INTO R28, PROCEED TO PEZVALLEY ROAD, DROP OFF, PROCEED TO SEGAETSHO ROAD DROP OFF, PROCEED TO NGQONYELA STREET, DROP OFF, PROCEED TO FOUR-WAY STOP, DROP OFF, PROCEED TO MAIN REEF ROAD IN RANDFONTEIN, TURN LEFT INTO TWEEDE STREET, TURN RIGHT INTO VILLAGE STREET, DROP OFF, PROCEED TO SUTHERLAND STREET, TURN LEFT INTO RANDFONTEIN STATION TAXI RANK, DROP OFF AND LOAD AND RETURN THE SAME ROUTE.
- 7.1.1.2 BEKKERSDAL MAIN TAXI RANK KHOMO-EA-HLABA (Origin), LEEUDOORN MINE TAXI RANK (Destination) -GPWRDMGWTS0511(1001H51001GY00051613)FROM BEKKERSDAL MAIN TAXI RANK, LOAD, TURN RIGHT INTO KHOMO-EA-HLABA STREET, PROCEED TO R28 ROAD, TURN LEFT INTO R28, THEN TURN RIGHT INTO N12, LEADING TO POTCHEFSTROOM, THEN TURN LEFT INTO A PRIVATE ROAD, DROP OFF AND LOAD, PROCEED PASS GLENHARVIE, THEN TURN RIGHT INTO A PRIVATE ROAD LEADING TO LEEUDORN MINE TAXI RANK DROP OFF AND LOAD AND RETURN THE SAME ROUTE.
- 7.1.1.3 WESTONARIA MAIN TAXI RANK (DAVIES STREET) (Origin), LIBANON MINE TAXI RANK (Destination) -GPWRDMGWTS0514(1000VO1001GZ00051614)FROM WESTONARIA DAVIES STREET TAXI RANK, LOAD, TURN

LEFT INTO PRESIDENT STYN STREET, TURN RIGHT INTO BOTHA STREET WHICH JOINS BRIDGES STREET, THEN PROCEED STRAIGHT TO LIBANON MINE TAXI RANK. DROP OFF AND LOAD. AND RETURN THE SAME ROUTE

- 7.1.1.3 WESTONARIA MAIN TAXI RANK (DAVIES STREET) (Origin), CARLETONVILLE MAIN TAXI RANK (Destination) -GPWRDMGWTS0528(1000VO10000M10051617)FROM DAVIES STREET TAXI RANK, LOAD, PROCEED INTO ALLEN STREET, TURN RIGHT INTO BOTHA STREET, TURN LEFT INTO LIBANON GOLD MINE PRIVATE ROAD, THEN TURN RIGHT INTO N12 (JOHANNESBURG-POTCHEFSTROOM ROAD), THEN TURN RIGHT INTO R501, PROCEED PASS COROBRICK, DROP OFF, PROCEED TO EAST-DRIEFONTEIN ROAD, DROP OFF, PROCEED TO WEST-DRIEFONTEIN ROAD, DROP OFF, PROCEED TO FOUR WAY STOP, TURN INTO AGNEW STREET, PROCEED OVER RAILWAY LINE INTO AGATE STREET,PROCEED PASS ANNAN ROAD, THEN TURN INTO ONYX AVENUE, THEN TURN LEFT INTO CARLETONVILLE TAXI RANK, DROP OFF AND LOAD. AND BACK SAME ROUTE.
- 7.1.1.3 BEKKERSDAL MAIN TAXI RANK KHOMO-EA-HLABA (Origin), POORTJIE MAIN TAXI RANK (Destination) -GWRDMGWTS0539(1001H51001H000050377)FROM BEKKERSDAL KHOMO-EA-HLABA TAXI RANK, LOAD, TURN LEFT INTO KHOMO-EA-HLABA STREET, PROCEED AND TURN LEFT INTO R28, PROCEED PASS FOURWAY STOP (JHB-POTCH), PROCEED ON R28 AND ENTER POORTJIE MAIN TAXI RANK, DROP OFF AND LOAD AND BACK USING SAME ROUTE TO BEKKERSDAL VIA WESTONARIA
- 7.1.1.3 BEKKERSDAL MAIN TAXI RANK KHOMO-EA-HLABA (Origin), KLOOF MINE TAXI RANK (Destination) -GPWRDMGWTS0519(1001H51001GX00050378)FROM BEKKERSDAL MAIN RANK INTO KHOMO-EA-HLABA STREET, LOAD, TURN LEFT INTO R28, PROCEED PAST SIMUNYE SETTLEMENT INTO FOURWAY STOP, THEN TURN RIGHT INTO N12, PROCEED TILL PROTEA, DROP OFF AND LOAD ALONG THE ROAD, PROCEED TILL LIBANON PRIVATE ROAD, DROP OFF AND PICK UP ALONG THE ROAD, PROCEED AND TURN LEFT INTO GLENHARVIE PRIVATE ROAD, PROCEED AND TURN LEFT INTO BARNSKLOOF DRIVE, DROP OFF AND PICK UP NEXT TO TOTAL GARAGE, PROCEED AND DROP OFF ALONG THE ROAD TILL STOP SIGN, THEN TURN LEFT INTO WATERSKLOOF STREET, PROCEED PASSING FOUR-WAY STOP, TURN RIGHT INTO BLOMSKLOOF STREET, DROP OFF AND PICK UP AT SPAR, PROCEED AND TURN RIGHT INTO DEVILIERS KLOOF STREET, DROP OFF AND PICK UP AT SPAR, PROCEED AND TURN LEFT INTO DEVILLIERS KLOOF STREET, DROP OFF AND PICK UP AT SPAR, PROCEED AND TURN RIGHT INTO DEVILLIERS KLOOF STREET, DROP OFF AND PICK UP AT SPAR, PROCEED AND TURN RIGHT INTO DEVILLIERS KLOOF STREET, DROP OFF AND PICK UP AT SPAR, PROCEED AND TURN RIGHT INTO DEVILLIERS KLOOF STREET, DROP OFF AND PICK UP AT SPAR, PROCEED AND TURN RIGHT INTO DEVILLIERS KLOOF STREET, DROP OFF AND PICK UP AT SPAR, PROCEED AND TURN RIGHT INTO DEVILLIERS KLOOF STREET, DROP OFF AND PICK UP AT SPAR, PROCEED AND TURN RIGHT INTO DEVILLIERS KLOOF STREET, DROP OFF AND PICK UP AT SPAR, PROCEED AND TURN LEFT INTO PROTEA STREET, PROCEED AND DROP OFF/PICK UP TILL PINE STREET AND RETURN THE SAME ROUTE, TURN LEFT INTO GLENHARVIE/KLOOF PRIVATE ROAD, PROCEED PASS KLOOF MINE OFFICES, DROP OFF AND PICK UP ALONG THE ROAD, PROCEED TO THREE WAY STOP AND TURN LEFT INTO KLOOF MINE TAXI RANK, DROP OFF AND LOAD AND BACK THE SAME ROUTE.
- 7.1.1.3 BEKKERSDAL MAIN TAXI RANK KHOMO-EA-HLABA (Origin), ELISBURG MINE TAXI RANK (Destination) -GPWRDMGWTS0518(1000141001GW00050379)FROM BEKKERSDAL MAIN RANK INTO KHOMO-EA-HLABA STREET, LOAD; PROCEED TO R28 ROAD, TURN LEFT INTO R28, THEN PROCEED STRAIGHT AND CROSS THE FOUR WAY STOP, DROP OFF AND PICK UP, THEN TURN RIGHT INTO A ROAD WHICH PASSES HILLSHAVEN, THEN TURN LEFT INTO A ROAD LEADING TOWARD THE MINE AND TURN LEFT INTO A PRIVATE MINE ROAD LEADING TO ELISBURG MINE RANK AND RETURN THE SAME ROUTE

1) AOGPGP01100192) D MATOLWENI 6005056368080 8	3) 1314 KGOMO YA HLABA STREET, BEKKERSDAL, WESTONARIA, 1779 GREATER WESTONARIA TRANSPORT SERVICES
4) not available New OL	5) 1 x 13 (Seating)
6)	Gazette Number: WR30 (18 Apr 2012)

- 7.1.) Proposed List of Routes
- 7.1.1.) Minibus taxi-type service
- 7.1.1.1. BEKKERSDAL MAIN TAXI RANK KHOMO-EA-HLABA (Origin), ELISBURG MINE TAXI RANK (Destination) -GPWRDMGWTS0518(1000141001GW00050379)FROM BEKKERSDAL MAIN RANK INTO KHOMO-EA-HLABA STREET, LOAD; PROCEED TO R28 ROAD, TURN LEFT INTO R28, THEN PROCEED STRAIGHT AND CROSS THE FOUR WAY STOP, DROP OFF AND PICK UP, THEN TURN RIGHT INTO A ROAD WHICH PASSES HILLSHAVEN, THEN TURN LEFT INTO A ROAD LEADING TOWARD THE MINE AND TURN LEFT INTO A PRIVATE MINE ROAD LEADING TO ELISBURG MINE RANK AND RETURN THE SAME ROUTE
- 7.1.1.2. BEKKERSDAL MAIN TAXI RANK KHOMO-EA-HLABA (Origin), POORTJIE MAIN TAXI RANK (Destination) -GWRDMGWTS0539(1001H51001H000050377)FROM BEKKERSDAL KHOMO-EA-HLABA TAXI RANK, LOAD, TURN LEFT INTO KHOMO-EA-HLABA STREET, PROCEED AND TURN LEFT INTO R28, PROCEED PASS FOURWAY

STOP (JHB-POTCH), PROCEED ON R28 AND ENTER POORTJIE MAIN TAXI RANK, DROP OFF AND LOAD AND BACK USING SAME ROUTE TO BEKKERSDAL VIA WESTONARIA

- 7.1.1.3. BEKKERSDAL MAIN TAXI RANK KHOMO-EA-HLABA (Origin), KLOOF MINE TAXI RANK (Destination) -GPWRDMGWTS0519(1001H51001GX00050378)FROM BEKKERSDAL MAIN RANK INTO KHOMO-EA-HLABA STREET, LOAD, TURN LEFT INTO R28, PROCEED PAST SIMUNYE SETTLEMENT INTO FOURWAY STOP, THEN TURN RIGHT INTO N12, PROCEED TILL PROTEA, DROP OFF AND LOAD ALONG THE ROAD, PROCEED TILL LIBANON PRIVATE ROAD, DROP OFF AND PICK UP ALONG THE ROAD, PROCEED AND TURN LEFT INTO GLENHARVIE PRIVATE ROAD, PROCEED AND TURN LEFT INTO BARNSKLOOF DRIVE, DROP OFF AND PICK UP NEXT TO TOTAL GARAGE, PROCEED AND DROP OFF ALONG THE ROAD TILL STOP SIGN, THEN TURN LEFT INTO WATERSKLOOF STREET, PROCEED PASSING FOUR-WAY STOP, TURN RIGHT INTO BLOMSKLOOF STREET, DROP OFF AND PICK UP AT SPAR, PROCEED AND TURN RIGHT INTO DEVILLIERS KLOOF STREET, DROP OFF AND PICK UP TILL T-JUNCTION, TURN LEFT INTO PROTEA STREET, PROCEED AND DROP OFF/PICK UP TILL PINE STREET AND RETURN THE SAME ROUTE, TURN LEFT INTO GLENHARVIE/KLOOF PRIVATE ROAD, PROCEED PASS KLOOF MINE OFFICES, DROP OFF AND PICK UP ALONG THE ROAD, PROCEED TO THREE WAY STOP AND TURN LEFT INTO KLOOF MINE TAXI RANK, DROP OFF AND LOAD AND BACK THE SAME ROUTE.
- 7.1.1.4. BEKKERSDAL MAIN TAXI RANK KHOMO-EA-HLABA (Origin), LEEUDOORN MINE TAXI RANK (Destination) -GPWRDMGWTS0511(1001H51001GY00051613)FROM BEKKERSDAL MAIN TAXI RANK, LOAD, TURN RIGHT INTO KHOMO-EA-HLABA STREET, PROCEED TO R28 ROAD, TURN LEFT INTO R28, THEN TURN RIGHT INTO N12, LEADING TO POTCHEFSTROOM, THEN TURN LEFT INTO A PRIVATE ROAD, DROP OFF AND LOAD, PROCEED PASS GLENHARVIE, THEN TURN RIGHT INTO A PRIVATE ROAD LEADING TO LEEUDORN MINE TAXI RANK DROP OFF AND LOAD AND RETURN THE SAME ROUTE.
- 7.1.1.5. WESTONARIA MAIN TAXI RANK (DAVIES STREET) (Origin), CARLETONVILLE MAIN TAXI RANK (Destination) -GPWRDMGWTS0528(1000VO10000M10051617)FROM DAVIES STREET TAXI RANK, LOAD, PROCEED INTO ALLEN STREET, TURN RIGHT INTO BOTHA STREET, TURN LEFT INTO LIBANON GOLD MINE PRIVATE ROAD, THEN TURN RIGHT INTO N12 (JOHANNESBURG-POTCHEFSTROOM ROAD), THEN TURN RIGHT INTO R501, PROCEED PASS COROBRICK, DROP OFF, PROCEED TO EAST-DRIEFONTEIN ROAD, DROP OFF, PROCEED TO WEST-DRIEFONTEIN ROAD, DROP OFF, PROCEED TO FOUR WAY STOP, TURN INTO AGNEW STREET, PROCEED OVER RAILWAY LINE INTO AGATE STREET,PROCEED PASS ANNAN ROAD, THEN TURN INTO ONYX AVENUE, THEN TURN LEFT INTO CARLETONVILLE TAXI RANK, DROP OFF AND LOAD. AND BACK SAME ROUTE.
- 7.1.1.6. WESTONARIA MAIN TAXI RANK (DAVIES STREET) (Origin), LIBANON MINE TAXI RANK (Destination) -GPWRDMGWTS0514(1000VO1001GZ00051614)FROM WESTONARIA DAVIES STREET TAXI RANK, LOAD, TURN LEFT INTO PRESIDENT STYN STREET, TURN RIGHT INTO BOTHA STREET WHICH JOINS BRIDGES STREET, THEN PROCEED STRAIGHT TO LIBANON MINE TAXI RANK. DROP OFF AND LOAD. AND RETURN THE SAME ROUTE
- 7.1.1.7. WESTONARIA MAIN TAXI RANK (DAVIES STREET) (Origin), RANDFONTEIN STATION MAIN TAXI RANK (Destination) - GPWRDMGWTS0526(1001GT1001G110050407)FROM FORBES STREET TAXI RANK, LOAD, PROCEED INTO FORBES STREET, PROCEED INTO BOTHA STREET, PROCEED UP TO EDWARDS STREET, TURN RIGHT INTO R28, PROCEED TO PEZVALLEY ROAD, DROP OFF, PROCEED TO SEGAETSHO ROAD DROP OFF, PROCEED TO NGQONYELA STREET, DROP OFF, PROCEED TO FOUR-WAY STOP, DROP OFF, PROCEED TO MAIN REEF ROAD IN RANDFONTEIN, TURN LEFT INTO TWEEDE STREET, TURN RIGHT INTO VILLAGE STREET, DROP OFF, PROCEED TO SUTHERLAND STREET, TURN LEFT INTO RANDFONTEIN STATION TAXI RANK, DROP OFF AND LOAD AND RETURN THE SAME ROUTE.
- 7.1.1.8. WESTONARIA MAIN TAXI RANK (DAVIES STREET) (Origin), VENTERSPOST AND TOWNSHIP PICK UP POINT NEXT TO POST OFFICE (Destination) - GPWRDMGWTS0520(1001GU1001H100050406)FROM WESTONARIA FORBES RANK, LOAD, TURN LEFT INTO FORBES STREET, THEN LEFT INTO CONDRINGTON STREET, THEN RIGHT OVER THE RAILWAY CROSSING, PROCEED AND TURN LEFT INTO VANDERBIJL STREET, PROCEED STRAIGHT TO VENTERPOST MINE, DROP OFF AND LOAD, THEN PROCEED TO VENTERPOST TOWNSHIP, DROP OFF AND LOAD. AND RETURN THE SAME ROUTE.
- 7.1.1.9. WESTONARIA MAIN TAXI RANK (EDWARD STREET) (Origin), COOKE 3 MINE TAXI RANK (Destination) -GPWRDMGWTS0527(1001GU1001HB10050405)FROM WESTONARIA EDWARD STREET MAIN TAXI RANK, LOAD, TURN RIGHT FORBES STREET, PROCEED AND TURN LEFT INTO VAN REEBIEK STREET, TURN LEFT INTO NEPTUNUS STREET, TURN RIGHT INTO R28, TURN LEFT INTO N12, PROCEED PASS SIMUNYE EXT 4, TURN LEFT INTO COOK SECTION PRIVATE RD, PROCEED ACROSS RAILWAY LINE, PROCEED AND ENTER COOK 3 MINE TAXI RANK, DROP OFF AND LOAD. RETURN THE SAME ROUTE

- 7.1.1.1 WESTONARIA MAIN TAXI RANK (DAVIES STREET) (Origin), KLOOF MINE TAXI RANK (Destination) -GPWRDMGWTS0510(1000VO1001GX00050404)FROM WESTONARIA DAVIES STREET TAXI RANK, LOAD, TURN LEFT INTO PRESIDENT STYN STREET, TURN RIGHT INTO VAN RIEBEECK STREET, TURN RIGHT INTO JAN BLIGNAUT STREET, THEN TURN RIGHT INTO N12 LEADING TO POTCHEFSTROOM, THEN TURN LEFT INTO A PRIVATE ROAD, DROP OFF AND PICK UP, TURN LEFT INTO BURNSKLOOF DRIVE, DROP OFF NEXT TO TOTAL GARAGE, PROCEED AND TURN LEFT INTO WATERKLOOF STREET, PROCEED PASS FOURWAY STOP, TURN RIGHT INTO BLOMSKLOOF DRIVE, PROCEED AND DROP OFF AND PICK UP AT SPAR, PROCEED AND TURN RIGHT INTO DE VILLIERSKLOOF STREET, DROP OFF, PROCEED AND TURN LEFT INTO PROTEA AVENUE, DROP OFF, TURN BACK AT PINE STREET AND RETURN ALONG PROTEA AVENUE, TURN LEFT INTO GLENHARVIE ROAD, PROCEED PASS KLOOF MINE MAIN OFFICES, PROCEED AND TURN LEFT NEXT TO THE KLOOF OLD POST OFFICES, PROCEED AND TURN RIGHT INTO THE MINE MAIN GATE, PROCEED INTO THE MINE TAXI RANK, DROP OFF AND LOAD.RETURN THE SAME ROUTE
- 7.1.1.1 WESTONARIA MAIN TAXI RANK (DAVIES STREET) (Origin), LENASIA & BARA STATION MAIN TAXI RANK (TRADE ROUTE MALL) (Destination) GPWRDMGWTS0522(1000VO1001H300050403)FROM WESTONARIA DAVIES STREET RANK, LOAD, PROCEED INTO PRESIDENT STREET, PROCEED INTO VAN RIEBEECK STREET, PROCEED INTO NEPUTUNUS STREET, TURN RIGHT INTO R28, THEN LEFT INTO N12, PROCEED TO ZUURBEKOM GARAGE, DROP OFF AND LOAD, PROCEED INTO R558, LEADING TO LENASIA, PROCEED OVER THE RAILWAY CROSSING, PROCEED TO TRADE ROUTE MALL MAIN RANK, DROP OFF BACK, RETURN BACK TO N12 LEADING TO JOHANNESBURG, THEN TURN LEFT INTO OLD POTCHEFSTROOM ROAD, PROCEED TO PROTEA GARDEN MALL, DROP OFF, PROCEED TO MOROKA POLICE STATION, DROP OFF ALONG THE ROAD, PROCEED TO BARAGWANATH TAXI RANK, DROP OFF AND LOAD. AND RETURN THE SAME ROUTE
- 7.1.1.1 BEKKERSDAL MAIN TAXI RANK KHOMO-EA-HLABA (Origin), WESTERN AREAS MINE MAIN TAXI RANK (Destination) - GPWRDMGWTS0538(1000VO1001GV00050401)FROM BEKKERSDAL MAIN TAXI RANK, LOAD, TURN LEFT INTO KHOMO-EA-HLABA STREET, TURN LEFT INTO R28, PROCEED PAST SIMUNYE SETTLEMENT, TURN LEFT INTO N12, THEN TURN RIGHT INTO PRIVATE ROAD LEADING TO WESTERN AREAS MINE TAXI RANK, DROP OFF AND LOAD. AND RETURN THE SAME ROUTE
- 7.1.1.1 WESTONARIA MAIN TAXI RANK (DAVIES STREET) (Origin), POORTJIE MAIN TAXI RANK (Destination) -GPWRDMGWTS0515(1000VO1001H000050400)FROM WESTONARIA DAVIES STREET RANK, LOAD, PROCEED INTO PRESIDENT STREET, PROCEED INTO NEPTUNUS STREET, THEN TURN RIGHT INTO R28, PROCEED PASS FOUR WAY STOP, ALONG R28 DROP OFF, PROCEED TO ENGEN GARAGE DROP OFF AND PICK UP, PROCEED TO JACHFONTEIN, DROP OFF AND PICK UP, PROCEED AND TURN LEFT INTO A ROAD LEADING TO POORTJIE MAIN RANK, DROP OFF AND LOAD AND RETURN THE SAME ROUTE
- 7.1.1.1 WESTONARIA MAIN TAXI RANK (DAVIES STREET) (Origin), ELISBURG MINE TAXI RANK (Destination) -GPWRDMGWTS0509(1000VO1001GW00050402)FROM WESTONARIA DAVIES STREET RANK, LOAD, PROCEED INTO PRESIDENT STREET, PROCEED INTO VAN RIEBEECK STREET, PROCEED INTO NEPTUNUS STREET, THEN TURN RIGHT INTO R28, PROCEED PASS FOUR WAY STOP, DROP OFF AND PICK UP ALONG R28, PROCEED INTO R28 ROAD LEADING TO VEREENIGING, THEN TURN RIGHT INTO A PRIVATE ROAD PASSING HILLSHAVEN, DROP OFF AND PICK UP, THEN PROCEED INTO D1520 ROAD, TURN LEFT INTO A PRIVATE ROAD LEADING TO ELISBURG MINE TAXI RANK. DROP OFF AND LOAD AND RETURN THE SAME ROUTE.
- 7.1.1.1 WESTONARIA MAIN TAXI RANK (DAVIES STREET) (Origin), LEEUDOORN MINE TAXI RANK (Destination) -GPWRDMGWTS0512(1000VO1001GY00050399)FROM WESTONARIA DAVIES STREET MAIN RANK, LOAD, TURN LEFT INTO PRESIDENT STEIN STREET, PROCEED AND TURN RIGHT INTO VAN BIEBEEK STREET, TURN RIGHT INTO JAN BLIGNAUT ROAD, PROCEED AND JOIN N12 LEADING TO POTCEFSTROOM, THEN TURN LEFT INTO A PRIVATE ROAD, DROP OFF AND LOAD, PROCEED PASS GLENHARVIE, THEN TURN RIGHT INTO A PRIVATE ROAD LEADING TO LEEUDORN MINE TAXI RANK, DROP OFF AND LOAD AND RETURN THE SAME ROUTE
- 7.1.1.1 BEKKERSDAL MAIN TAXI RANK KHOMO-EA-HLABA (Origin), RANDFONTEIN STATION MAIN TAXI RANK (Destination) - GPWRDMGWTS0525(1000141001G110050398)FROM KHOMO-EA-HLABA STREET, LOAD, TURN RIGHT INTO R28 TO RANDFONTEIN, PROCEED TO PELZVALLEY ROAD, DROP OFF AND PICK UP ALONG THE ROAD, PROCEED TO SEGAETSHO ROAD, DROP OFF AND PICK UP, PROCEED TO NGQONYELA STREET, DROP OFF AND PICK UP, PROCEED TO FOUR WAY STOP, DROP OFF, PROCEED TO RANDFONTEIN MAIN REEF ROAD, TURN LEFT INTO TWEEDE STREET, AND TURN RIGHT INTO VILLAGE STREET, DROP OFF, PROCEED TO SUTHERLAND STREET, TURN LEFT AND ENTER RANDFONTEIN STATION MAIN TAXI RANK, DROP OFF AND LOAD AND RETURN SAME ROUTE.

- 7.1.1.1 WESTONARIA MAIN TAXI RANK (FORGES STREET) (Origin), RANDFONTEIN STATION MAIN TAXI RANK (Destination) - GPWRDMGWTS0501(1001GT1001G110050397)FROM WESTONARIA FORBES STREET MAIN TAXI RANK, LOAD, PROCEED INTO FORBES STREET, PROCEED INTO BOTHA STREET, PROCEED TO EDWARD STREET, PROCEED INTO R28, DROP-OFF AND LOAD NEXT TO SEGAETSHO ROAD, PROCEED TO NGQONYELA STREET, DROP -OFF AND PICK UP, PROCEED TO FOUR WAYS STOP, DROP OFF, PROCEED TO RANDFONTEIN MAIN REEF ROAD AND THEN TURN LEFT INTO TWEEDE STREET, TURN RIGHT INTO VILLAGE STREET, DROP OFF, PROCEED TO SUTHERLAND STREET, TURN RIGHT INTO RANDFONTEIN STATION MAIN TAXI RANK, DROP OFF AND LOAD. RETURN THE SAME ROUTE
- 7.1.1.1 BEKKERSDAL MAIN TAXI RANK KHOMO-EA-HLABA (Origin), MACHAENENG TAXI RANK (Destination) -GPWRDMGWTS0547(1000141001H800050395)FROM BEKKERSDAL TAXI RANK, LOAD, TURN LEFT INTO KHOMO-EA-HLABA STREET, PROCEED AND TURN LEFT INTO R28 TO VEREENIGING, PROCEED AND PASS THE JHB-POTCH FOUR-WAY STOP. PROCEED ON R28 AND TURN LEFT INTO GOLDEN HIGHWAY, AND TURN RIGHT INTO EVATON. COLLECT HAWKERS FROM THE FOLLOWING ADDRESS – 293 AVENDAL RD, 276 BATES ROAD, 293 WEST ROAD, 380 AVONDAL ROAD, 277 AVONDAL RD BACK THE SAME ROUTE
- 7.1.1.1 BEKKERSDAL MAIN TAXI RANK KHOMO-EA-HLABA (Origin), JOHANNESBURG WANDERES MAIN RANK (Destination) - GPWRDMGWTS0524(1000141001H600050394)FROM BEKKERSDAL TAXI RANK, LOAD, PROCEED INTO KHOMO-EA-HLABA STREET, PROCEED PASS BEKKERSDAL WEST CLINIC UNTIL STOP SIGN, TURN RIGHT INTO R28. AT THE FOUR-WAY STOP, TURN LEFT INTO N12, PROCEED PASS ZUURBEKOM GARAGE, DROP OFF AND PICK UP, PROCEED TO LENZ N12 ROBOT, DROP OFF ALONG THE ROAD, PROCEED PASS THE SOWETO TURN-OFF, PROCEED ON N12, TURN LEFT INTO M2 EAST AND THEN TURN INTO RISSIK STREET. TURN RIGHT INTO BREE STREET AND THEN TURN LEFT INTO WANDERERS STREET, PROCEED AND ENTER WANDERES TAXI RANK. DROP OFF AND LOAD AND BACK THE SAME ROUTE.
- 7.1.1.2 BEKKERSDAL MAIN TAXI RANK KHOMO-EA-HLABA (Origin), WESTERN AREAS MINE MAIN TAXI RANK (Destination) - GPWRDMGWTS0517(1000141001GV00050391)FROM BEKKERSDAL MAIN RANK KHOMO-EA-HLABA STREET, LOAD,TURN LEFT INTO R28 PROCEED, PROCEED PAST SIMUNYE SETTLEMENT, PROCEED TO FOUR WAY STOP, DROP OFF AND LOAD THEN TURN LEFT INTO N12, THEN TURN RIGHT INTO A PRIVATE ROAD LEADING STRAIGHT TO WESTERN AREAS MINE TAXI RANK, DROP OFF AND LOAD AND RETURN THE SAME ROUTE
- 7.1.1.2 BEKKERSDAL MAIN TAXI RANK KHOMO-EA-HLABA (Origin), CARLETONVILLE MAIN TAXI RANK (Destination) -GPWRDMGWTS0529(10001410000M10050393)FROM BEKKERSDAL TAXI RANK ON KHOMO-EA-HLABA STREET, LOAD, TURN LEFT INTO R28, PROCEED PAST SIMUNYE SETTLEMENT UNTIL FOURWAY STOP (JOHANNESBURG-POTCHEFSTROOM). TURN RIGHT INTO N12 WEST, PROCEED AND TURN RIGHT INTO R501, PROCEED TO COROBRICK, DROP OFF, PROCEED TO EAST-DRIEFONTEIN ROAD, DROP OFF, PROCEED TO WEST-DRIEFONTEIN ROAD, DROP OFF, PROCEED TO FOURWAY STOP, TURN RIGHT INTO AGNEW ROAD, PROCEED OVER RAILWAY LINE INTO AGATE STREET, PROCEED PASS ANNAN ROAD, THEN TURN INTO ONXY AVENUE, AND THEN TURN LEFT INTO CARLETONVILLE TAXI RANK, DROP OFF AND LOAD AND BACK THE SAME ROUTE
- 7.1.1.2 BEKKERSDAL MAIN TAXI RANK KHOMO-EA-HLABA (Origin), WESTONARIA MAIN TAXI RANK (EDWARD STREET) (Destination) - GPWRDMGWTS0505(1000141001GU00050392)FROM BEKKERSDAL MAIN TAXI RANK, LOAD, TURN RIGHT INTO KHOMO-EA-HLABA STREET, PROCEED AND TURN LEFT INTO R28, PROCEED AND TURN RIGHT INTO VAN DER BEIJL STREET. DROP OFF AND PICK UP, PROCEED TO GRINAKER, DROP OFF AND PICK UP, THEN TURN LEFT TO RAILWAY CROSSING, THEN TURN RIGHT INTO INDUSTRIAL AREA INTO DARFCALL STREET, PROCEED AND TURN LEFT INTO EDWARD AVENUE, PROCEED AND TURN RIGHT INTO THE WESTONARIA EDWARD STREET TAXI RANK. DROP OFF AND LOAD.

RETURN THE SAM EROUTE

ALTERNATIVELY: FROM R28, DROP OFF AT REAKAGA ROAD, PROCEED AND TURN BACK INTO EDWARD STREET, PROCEED ON EDWARD AND DROP OFF ALONG THE ROAD, PROCEED UNTIL YOU EBTER THE WESTONARION EDWARD STREET TAXI RANK

RETURN: TURN RIGHT INTO FORBES STREET, TURN LEFT INTO BOTHA STREET, TURN RIGHT INTO EDWARD STREET, AND PROCEED THROUGH THE SAME ROUTE TO BEKKERSDAL MAIN TAXI RANK.

7.1.1.2 BEKKERSDAL MAIN TAXI RANK KHOMO-EA-HLABA (Origin), LENASIA & BARA MAIN TAXI RANK (STATRADE ROUTE MALL) (Destination) - GPWRDMGWTS0521(1000141001H200050390)FROM BEKKERSDAL MAIN RANK, RIGHT INTO KHOMO-EA-HLABA STREET, LOAD, THEN TURN LEFT INTO R28, THEN TURN LEFT INTO N12 LEADING TO JOHANNESBURG, THEN TURN RIGHT INTO R558 LEADING TO LENASIA, THEN TURN LEFT AND PROCEED OVER THE RAILWAY CROSSING, PROCEED TO MAIN RANK TRADE ROUTE MALL, DROP OFF, THEN BACK TO N12 LEADING TO JOHANNESBURG, THEN TURN LEFT INTO OLD POTCHEFSTROOM ROAD, STRAIGHT, PASS PROTEA GARDENS MALL, DROP OFF, PROCEED TO MOROKA POLICE STATION, DROP OFF ALONG THE ROAD, PROCEED TO PIMVILLE, DROP OFF, PROCEED TO BARAGWANATH TAXI RANK, DROP OFF AND LOAD AND RETURN THE SAME ROUTE.

- 7.1.1.2 BEKKERSDAL MAIN TAXI RANK KHOMO-EA-HLABA (Origin), COOKE 1, 2,3 & DOORNKOP MINE TAXI RANK (Destination) - GPWRDMGWTS0530(1000141001HA10050389)FROM BEKKERSDAL MAIN RANK, LOAD, TURN LEFT INTO KHOMO-EA-HLABA STREET, TURN LEFT INTO PANYA-PANYA STREET, THEN PROCEED TOWARDS THE NORTH-WEST, EXIT INTO THE ROAD BETWEEN R28 & R559, THEN TURN RIGHT INTO COOKE 2 MINE RANK, DROP OFF AND LOAD, PROCEED TO COOKE 3 MINE RANK, DROP OFF AND LOAD,PROCEED TO COOKE 1 MINE RANK, DROP OFF AND LOAD,RETURN BACK TO R559, PROCEED AND TURN LEFT INTO R558, PROCEED AND RETURN THE SAME ROUTE TO BEKKERSDAL
- 7.1.1.2 BEKKERSDAL MAIN TAXI RANK KHOMO-EA-HLABA (Origin), LERATON HOSPITAL TAXI RANK (Destination) -GPWRDMGWTS0531(1000141001H910050388)FROM BEKKERSDAL MAIN RANK, LOAD, TURN LEFT INTO KHOMO-EA-HLABA STREET, TURN LEFT INTO PANYA-PANYA STREET, PROCEED TO THE NORTH WEST EXIT, TURN RIGHT INTO THE ROAD BETWEEN R28 & R558, THEN STRAIGHT AND TURN LEFT INTO R559. THEN STRAIGHT AND PASS A FOURWAY STOP, AND LEFT INTO LERATONG HOSPITAL MAIN TAXI RANK, DROP OFF AND LOAD. AND RETURN SAME ROUTE
- 7.1.1.2 BEKKERSDAL MAIN TAXI RANK KHOMO-EA-HLABA (Origin), VENTERSPOST AND TOWNSHIP PICK UP POINT NEXT TO POST OFFICE (Destination) - GPWRDMGWTS0532(1000141001H100050387)FROM BEKKERSDAL MAIN RANK, LOAD, TURN LEFT INTO KHOMO-EA-HLABA STREET, PROCEED STRAIGHT AND PASS THE R28, TURN RIGHT INTO A ROAD LEADING TO VENTERSPOST, PROCEED AND DROP OFF AT STOP SIGN, TURN RIGHT INTO VENTERSPOST PRIVATE ROAD, PROCEED AND ENTER VENTERSPOST TOWNSHIP TEMPORARY TAXI RANK NEXT TO POST OFFICE, DROP OFF AND LOAD. RETURN BACK THE SAME ROUTE
- 7.1.1.2 BEKKERSDAL MAIN TAXI RANK KHOMO-EA-HLABA (Origin), ELISBURG MINE TAXI RANK (Destination) -GPWRDMGWTS0537(1000141001GW00050386)FROM BEKKERSDAL MAIN RANK, LOAD, TURN LEFT INTO KHOMO-EA-HLABA STREET, PROCEED AND TURN LEFT INTO R28,TURN RIGHT INTO N12, PROCEED STRAIGHT UNTIL TURNING RIGHT INTO ROAD PASSING HILLSHAVEN, TURN LEFT INTO ROAD LEADING TO ELISBURG MINE TAXI RANK, DROP OFF AND LOAD AND RETURN BACK TO BEKKERSDAL PASS WESTONARIA
- 7.1.1.2 BEKKERSDAL MAIN TAXI RANK KHOMO-EA-HLABA (Origin), KLOOF MINE TAXI RANK (Destination) -GWRDMGWTS0536(1000141001GX00050384)FROM BEKKERSDAL MAIN RANK, LOAD, TURN LEFT INTO KHOMO-EA-HLABA STREET, PROCEED AND TURN LEFT INTO R28, TURN RIGHT INTO N12, THEN TURN LEFT INTO ROAD PASSING GLENHARVIE, THEN TURN LEFT INTO PRIVATE ROAD LEADING STRAIGHT TO KLOOF MINE TAXI RANK, DROP OFF AND LOAD AND RETURN BACK SAME ROUTE
- 7.1.1.2 BEKKERSDAL MAIN TAXI RANK KHOMO-EA-HLABA (Origin), LIBANON MINE TAXI RANK (Destination) -GPWRDMGWTS0534(1000141001GZ00050383)FROM BEKEKRSDAL MAIN RANK, LOAD, TURN LEFT INTO KHOMO-EA-HLABA STREET, PROCEED AND TURN LEFT INTO R28, TURN RIGHT INTO VANDERBIJL STREET, TURN LEFT AND PROCEED OVER RAILWAY LINE, TURN RIGHT INTO BRIDGES STREET, THEN PROCEED STRAIGHT TO LIBANON MINE TAXI RANK, DROP OFF AND LOAD RETURN USING SAME ROUTE BACK TO BEKKERSDAL
- 7.1.1.3 BEKKERSDAL MAIN TAXI RANK KHOMO-EA-HLABA (Origin), CARLETONVILLE MAIN TAXI RANK (Destination) -GPWRDMGWTS0535(10001410000M10050385)FROM BEKKERSDAL MAIN RANK, LOAD, TURN LEFT INTO KHOMO-EA-HLABA STREET, PROCEED AND TURN LEFT INTO R28, PROCEED TILL FOUR-WAY STOP (JHB-POTCH), TURN RIGHT INTO N12 WEST, PROCEED AND TURN RIGHT INTO R501, PROCEED UNTIL FOUR-WAY STOP, TURN RIGHT INTO ADNEW STREET, PROCEED OVER RAILWAY LINE INTO AGATE STREET, PROCEED ACROSS ANNAN ROAD, PROCEED INTO ONXY AVENUE, THEN TURN LEFT INTO CARLETONVILLE TAXI RANK, DROP OFF AND LOAD AND BACK THE SAME ROUTE
- 7.1.1.3 BEKKERSDAL MAIN TAXI RANK KHOMO-EA-HLABA (Origin), LEEUDOORN MINE TAXI RANK (Destination) -GPWRDMGWTS0533(1000141001GY00050382)FROM BEKKERSDAL MAIN RANK, LOAD, TURN LEFT INTO KHOMO-EA-HLABA STREET, PROCEED AND TURN LEFT INTO R28, THEN TURN RIGHT INTO N12, TURN LEFT INTO PRIVATE ROAD PASSING GLENHARVIE, THEN TURN RIGHT INTO LEEUDORN MINE TAXI RANK, DROP OFF AND LOAD. AND RETURN SAME ROUTE

9

- 7.1.1.3 WESTONARIA MAIN TAXI RANK (DAVIES STREET) (Origin), WESTERN AREAS MINE MAIN TAXI RANK (Destination) - GPWRDMGWTS0508(1000141001GV00050381)FROM WESTONARIA DAVIES STREET RANK, LOAD, PROCEED INTO PRESIDENT STREET, PROCEED INTO VAN RIEBECK STREET, PROCEED INTO NEPTUNUS STREET, THEN TURN RIGHT INTO R28, PROCEED AND TURN LEFT INTO N12, THEN TURN RIGHT INTO A PRIVATE ROAD LEADING STRAIGHT TO WESTERN AREAS MINE TAXI RANK, DROP OFF AND LOAD AND RETURN THE SAME ROUTE.
- 7.1.1.3 BEKKERSDAL MAIN TAXI RANK KHOMO-EA-HLABA (Origin), LIBANON MINE TAXI RANK (Destination) -GPWRDMGWTS0513(1001H51001GZ00050376)FROM BEKEKRSDAL MAIN RANK, LOAD, TURN LEFT INTO KHOMO-EA-HLABA STREET, PROCEED TO R28 ROAD,TURN LEFT INTO R28, TURN RIGHT INTO VANDERBIJL STREET, TURN LEFT AND PROCEED OVER THE RAIL-WAY CROSSING,THEN TURN RIGHT AND LEFT THEN PROCEED STRAIGHT AND TURN RIGHT INTO BRIDGES STREET, PROCEED STRAIGHT TO LIBANON MINE TAXI RANK, DROP OFF AND LOAD RETURN USING SAME ROUTE BACK TO BEKKERSDAL
- 7.1.1.3 BEKKERSDAL MAIN TAXI RANK KHOMO-EA-HLABA (Origin), POORTJIE MAIN TAXI RANK (Destination) -GPWRDMGWTS0516(1000141001H000050380)FROM BEKKERSDAL MAIN RANK KHOMO-EA-HLABA STREET, LOAD, TURN LEFT INTO R28, PROCEED PAST SIMUNYE SETTLEMENT, PROCEED PASS FOUR WAY STOP, PROCEED ALONG R28 TO ENGEN GARAGE, DROP OFF AND PICK UP, THEN PROCEED STRAIGHT ALONG A ROAD LEADING TO VEREENIGING THEN TURN LEFT INTO A ROAD LEADING TO POORTJIE TAXI RANK, DROP

OFF AND LOAD AND RETURN THE SAME ROUTE.

1) AOGPGP0110019 2) BS MBUZWENI 6907285335089 9	3) 3499 MEHLOMAKHULU STREET, BEKKERSDAL, WESTONARIA, 1779 GREATER WESTONARIA TRANSPORT SERVICES
4) not available New OL	5) 1 x 13 (Seating)
6)	Gazette Number: WR30 (18 Apr 2012)

7.1.) Proposed List of Routes

7.1.1.) Minibus taxi-type service

- 7.1.1.1. BEKKERSDAL MAIN TAXI RANK KHOMO-EA-HLABA (Origin), POORTJIE MAIN TAXI RANK (Destination) -GPWRDMGWTS0516(1000141001H000050380)FROM BEKKERSDAL MAIN RANK KHOMO-EA-HLABA STREET, LOAD, TURN LEFT INTO R28, PROCEED PAST SIMUNYE SETTLEMENT, PROCEED PASS FOUR WAY STOP, PROCEED ALONG R28 TO ENGEN GARAGE, DROP OFF AND PICK UP, THEN PROCEED STRAIGHT ALONG A ROAD LEADING TO VEREENIGING THEN TURN LEFT INTO A ROAD LEADING TO POORTJIE TAXI RANK, DROP OFF AND LOAD AND RETURN THE SAME ROUTE.
- 7.1.1.2. WESTONARIA MAIN TAXI RANK (DAVIES STREET) (Origin), WESTERN AREAS MINE MAIN TAXI RANK (Destination) - GPWRDMGWTS0508(1000141001GV00050381)FROM WESTONARIA DAVIES STREET RANK, LOAD, PROCEED INTO PRESIDENT STREET, PROCEED INTO VAN RIEBECK STREET, PROCEED INTO NEPTUNUS STREET, THEN TURN RIGHT INTO R28, PROCEED AND TURN LEFT INTO N12, THEN TURN RIGHT INTO A PRIVATE ROAD LEADING STRAIGHT TO WESTERN AREAS MINE TAXI RANK, DROP OFF AND LOAD AND RETURN THE SAME ROUTE.
- 7.1.1.3. BEKKERSDAL MAIN TAXI RANK KHOMO-EA-HLABA (Origin), CARLETONVILLE MAIN TAXI RANK (Destination) -GPWRDMGWTS0535(10001410000M10050385)FROM BEKKERSDAL MAIN RANK, LOAD, TURN LEFT INTO KHOMO-EA-HLABA STREET, PROCEED AND TURN LEFT INTO R28, PROCEED TILL FOUR-WAY STOP (JHB-POTCH), TURN RIGHT INTO N12 WEST, PROCEED AND TURN RIGHT INTO R501, PROCEED UNTIL FOUR-WAY STOP, TURN RIGHT INTO ADNEW STREET, PROCEED OVER RAILWAY LINE INTO AGATE STREET, PROCEED ACROSS ANNAN ROAD, PROCEED INTO ONXY AVENUE, THEN TURN LEFT INTO CARLETONVILLE TAXI RANK, DROP OFF AND LOAD AND BACK THE SAME ROUTE
- 7.1.1.4. BEKKERSDAL MAIN TAXI RANK KHOMO-EA-HLABA (Origin), KLOOF MINE TAXI RANK (Destination) -GWRDMGWTS0536(1000141001GX00050384)FROM BEKKERSDAL MAIN RANK, LOAD, TURN LEFT INTO KHOMO-EA-HLABA STREET, PROCEED AND TURN LEFT INTO R28, TURN RIGHT INTO N12, THEN TURN LEFT INTO ROAD PASSING GLENHARVIE, THEN TURN LEFT INTO PRIVATE ROAD LEADING STRAIGHT TO KLOOF MINE TAXI RANK, DROP OFF AND LOAD AND RETURN BACK SAME ROUTE

7.1.1.5. BEKKERSDAL MAIN TAXI RANK KHOMO-EA-HLABA (Origin), LEEUDOORN MINE TAXI RANK (Destination) -

GPWRDMGWTS0533(1000141001GY00050382)FROM BEKKERSDAL MAIN RANK, LOAD, TURN LEFT INTO KHOMO-EA-HLABA STREET, PROCEED AND TURN LEFT INTO R28, THEN TURN RIGHT INTO N12, TURN LEFT INTO PRIVATE ROAD PASSING GLENHARVIE, THEN TURN RIGHT INTO LEEUDORN MINE TAXI RANK, DROP OFF AND LOAD. AND RETURN SAME ROUTE

- 7.1.1.6. BEKKERSDAL MAIN TAXI RANK KHOMO-EA-HLABA (Origin), LIBANON MINE TAXI RANK (Destination) -GPWRDMGWTS0534(1000141001GZ00050383)FROM BEKEKRSDAL MAIN RANK, LOAD, TURN LEFT INTO KHOMO-EA-HLABA STREET, PROCEED AND TURN LEFT INTO R28, TURN RIGHT INTO VANDERBIJL STREET, TURN LEFT AND PROCEED OVER RAILWAY LINE, TURN RIGHT INTO BRIDGES STREET, THEN PROCEED STRAIGHT TO LIBANON MINE TAXI RANK, DROP OFF AND LOAD RETURN USING SAME ROUTE BACK TO BEKKERSDAL
- 7.1.1.7. BEKKERSDAL MAIN TAXI RANK KHOMO-EA-HLABA (Origin), ELISBURG MINE TAXI RANK (Destination) -GPWRDMGWTS0537(1000141001GW00050386)FROM BEKKERSDAL MAIN RANK, LOAD, TURN LEFT INTO KHOMO-EA-HLABA STREET, PROCEED AND TURN LEFT INTO R28,TURN RIGHT INTO N12, PROCEED STRAIGHT UNTIL TURNING RIGHT INTO ROAD PASSING HILLSHAVEN, TURN LEFT INTO ROAD LEADING TO ELISBURG MINE TAXI RANK, DROP OFF AND LOAD AND RETURN BACK TO BEKKERSDAL PASS WESTONARIA
- 7.1.1.8. BEKKERSDAL MAIN TAXI RANK KHOMO-EA-HLABA (Origin), VENTERSPOST AND TOWNSHIP PICK UP POINT NEXT TO POST OFFICE (Destination) - GPWRDMGWTS0532(1000141001H100050387)FROM BEKKERSDAL MAIN RANK, LOAD, TURN LEFT INTO KHOMO-EA-HLABA STREET, PROCEED STRAIGHT AND PASS THE R28, TURN RIGHT INTO A ROAD LEADING TO VENTERSPOST, PROCEED AND DROP OFF AT STOP SIGN, TURN RIGHT INTO VENTERSPOST PRIVATE ROAD, PROCEED AND ENTER VENTERSPOST TOWNSHIP TEMPORARY TAXI RANK NEXT TO POST OFFICE, DROP OFF AND LOAD. RETURN BACK THE SAME ROUTE
- 7.1.1.9. BEKKERSDAL MAIN TAXI RANK KHOMO-EA-HLABA (Origin), LERATON HOSPITAL TAXI RANK (Destination) -GPWRDMGWTS0531(1000141001H910050388)FROM BEKKERSDAL MAIN RANK, LOAD, TURN LEFT INTO KHOMO-EA-HLABA STREET, TURN LEFT INTO PANYA-PANYA STREET, PROCEED TO THE NORTH WEST EXIT, TURN RIGHT INTO THE ROAD BETWEEN R28 & R558, THEN STRAIGHT AND TURN LEFT INTO R559. THEN STRAIGHT AND PASS A FOURWAY STOP, AND LEFT INTO LERATONG HOSPITAL MAIN TAXI RANK, DROP OFF AND LOAD. AND RETURN SAME ROUTE
- 7.1.1.1 BEKKERSDAL MAIN TAXI RANK KHOMO-EA-HLABA (Origin), COOKE 1, 2,3 & DOORNKOP MINE TAXI RANK (Destination) - GPWRDMGWTS0530(1000141001HA10050389)FROM BEKKERSDAL MAIN RANK, LOAD, TURN LEFT INTO KHOMO-EA-HLABA STREET, TURN LEFT INTO PANYA-PANYA STREET, THEN PROCEED TOWARDS THE NORTH-WEST, EXIT INTO THE ROAD BETWEEN R28 & R559, THEN TURN RIGHT INTO COOKE 2 MINE RANK, DROP OFF AND LOAD, PROCEED TO COOKE 3 MINE RANK, DROP OFF AND LOAD,PROCEED TO COOKE 1 MINE RANK, DROP OFF AND LOAD,RETURN BACK TO R559, PROCEED AND TURN LEFT INTO R558, PROCEED AND RETURN THE SAME ROUTE TO BEKKERSDAL
- 7.1.1.1 BEKKERSDAL MAIN TAXI RANK KHOMO-EA-HLABA (Origin), LENASIA & BARA MAIN TAXI RANK (STATRADE ROUTE MALL) (Destination) - GPWRDMGWTS0521(1000141001H200050390)FROM BEKKERSDAL MAIN RANK, RIGHT INTO KHOMO-EA-HLABA STREET, LOAD, THEN TURN LEFT INTO R28, THEN TURN LEFT INTO N12 LEADING TO JOHANNESBURG, THEN TURN RIGHT INTO R558 LEADING TO LENASIA, THEN TURN LEFT AND PROCEED OVER THE RAILWAY CROSSING, PROCEED TO MAIN RANK TRADE ROUTE MALL, DROP OFF, THEN BACK TO N12 LEADING TO JOHANNESBURG, THEN TURN LEFT INTO OLD POTCHEFSTROOM ROAD, STRAIGHT, PASS PROTEA GARDENS MALL, DROP OFF, PROCEED TO MOROKA POLICE STATION, DROP OFF ALONG THE ROAD, PROCEED TO PIMVILLE, DROP OFF, PROCEED TO BARAGWANATH TAXI RANK, DROP OFF AND LOAD AND RETURN THE SAME ROUTE.
- 7.1.1.1 BEKKERSDAL MAIN TAXI RANK KHOMO-EA-HLABA (Origin), WESTERN AREAS MINE MAIN TAXI RANK (Destination) - GPWRDMGWTS0517(1000141001GV00050391)FROM BEKKERSDAL MAIN RANK KHOMO-EA-HLABA STREET, LOAD, TURN LEFT INTO R28 PROCEED, PROCEED PAST SIMUNYE SETTLEMENT, PROCEED TO FOUR WAY STOP, DROP OFF AND LOAD THEN TURN LEFT INTO N12, THEN TURN RIGHT INTO A PRIVATE ROAD LEADING STRAIGHT TO WESTERN AREAS MINE TAXI RANK, DROP OFF AND LOAD AND RETURN THE SAME ROUTE
- 7.1.1.1 BEKKERSDAL MAIN TAXI RANK KHOMO-EA-HLABA (Origin), CARLETONVILLE MAIN TAXI RANK (Destination) -GPWRDMGWTS0529(10001410000M10050393)FROM BEKKERSDAL TAXI RANK ON KHOMO-EA-HLABA STREET, LOAD, TURN LEFT INTO R28, PROCEED PAST SIMUNYE SETTLEMENT UNTIL FOURWAY STOP

(JOHANNESBURG-POTCHEFSTROOM). TURN RIGHT INTO N12 WEST, PROCEED AND TURN RIGHT INTO R501, PROCEED TO COROBRICK, DROP OFF, PROCEED TO EAST-DRIEFONTEIN ROAD, DROP OFF, PROCEED TO WEST-DRIEFONTEIN ROAD, DROP OFF, PROCEED TO FOURWAY STOP, TURN RIGHT INTO AGNEW ROAD, PROCEED OVER RAILWAY LINE INTO AGATE STREET, PROCEED PASS ANNAN ROAD, THEN TURN INTO ONXY AVENUE, AND THEN TURN LEFT INTO CARLETONVILLE TAXI RANK, DROP OFF AND LOAD AND BACK THE SAME ROUTE

7.1.1.1 BEKKERSDAL MAIN TAXI RANK KHOMO-EA-HLABA (Origin), WESTONARIA MAIN TAXI RANK (EDWARD STREET) (Destination) - GPWRDMGWTS0505(1000141001GU00050392)FROM BEKKERSDAL MAIN TAXI RANK, LOAD, TURN RIGHT INTO KHOMO-EA-HLABA STREET, PROCEED AND TURN LEFT INTO R28, PROCEED AND TURN RIGHT INTO VAN DER BEIJL STREET. DROP OFF AND PICK UP, PROCEED TO GRINAKER, DROP OFF AND PICK UP, THEN TURN LEFT TO RAILWAY CROSSING, THEN TURN RIGHT INTO INDUSTRIAL AREA INTO DARFCALL STREET, PROCEED AND TURN LEFT INTO EDWARD AVENUE, PROCEED AND TURN RIGHT INTO THE WESTONARIA EDWARD STREET TAXI RANK. DROP OFF AND LOAD.

RETURN THE SAM EROUTE

ALTERNATIVELY: FROM R28, DROP OFF AT REAKAGA ROAD, PROCEED AND TURN BACK INTO EDWARD STREET, PROCEED ON EDWARD AND DROP OFF ALONG THE ROAD, PROCEED UNTIL YOU EBTER THE WESTONARION EDWARD STREET TAXI RANK

RETURN: TURN RIGHT INTO FORBES STREET, TURN LEFT INTO BOTHA STREET, TURN RIGHT INTO EDWARD STREET, AND PROCEED THROUGH THE SAME ROUTE TO BEKKERSDAL MAIN TAXI RANK.

- 7.1.1.1 BEKKERSDAL MAIN TAXI RANK KHOMO-EA-HLABA (Origin), JOHANNESBURG WANDERES MAIN RANK (Destination) - GPWRDMGWTS0524(1000141001H600050394)FROM BEKKERSDAL TAXI RANK, LOAD, PROCEED INTO KHOMO-EA-HLABA STREET, PROCEED PASS BEKKERSDAL WEST CLINIC UNTIL STOP SIGN, TURN RIGHT INTO R28. AT THE FOUR-WAY STOP, TURN LEFT INTO N12, PROCEED PASS ZUURBEKOM GARAGE, DROP OFF AND PICK UP, PROCEED TO LENZ N12 ROBOT, DROP OFF ALONG THE ROAD, PROCEED PASS THE SOWETO TURN-OFF, PROCEED ON N12, TURN LEFT INTO M2 EAST AND THEN TURN INTO RISSIK STREET. TURN RIGHT INTO BREE STREET AND THEN TURN LEFT INTO WANDERERS STREET, PROCEED AND ENTER WANDERES TAXI RANK. DROP OFF AND LOAD AND BACK THE SAME ROUTE.
- 7.1.1.1 BEKKERSDAL MAIN TAXI RANK KHOMO-EA-HLABA (Origin), MACHAENENG TAXI RANK (Destination) -GPWRDMGWTS0547(1000141001H800050395)FROM BEKKERSDAL TAXI RANK, LOAD, TURN LEFT INTO KHOMO-EA-HLABA STREET, PROCEED AND TURN LEFT INTO R28 TO VEREENIGING, PROCEED AND PASS THE JHB-POTCH FOUR-WAY STOP. PROCEED ON R28 AND TURN LEFT INTO GOLDEN HIGHWAY, AND TURN RIGHT INTO EVATON. COLLECT HAWKERS FROM THE FOLLOWING ADDRESS – 293 AVENDAL RD, 276 BATES ROAD, 293 WEST ROAD, 380 AVONDAL ROAD, 277 AVONDAL RD BACK THE SAME ROUTE
- 7.1.1.1 WESTONARIA MAIN TAXI RANK (FORGES STREET) (Origin), RANDFONTEIN STATION MAIN TAXI RANK (Destination) - GPWRDMGWTS0501(1001GT1001G110050397)FROM WESTONARIA FORBES STREET MAIN TAXI RANK, LOAD, PROCEED INTO FORBES STREET, PROCEED INTO BOTHA STREET, PROCEED TO EDWARD STREET, PROCEED INTO R28, DROP-OFF AND LOAD NEXT TO SEGAETSHO ROAD, PROCEED TO NGQONYELA STREET, DROP -OFF AND PICK UP, PROCEED TO FOUR WAYS STOP, DROP OFF, PROCEED TO RANDFONTEIN MAIN REEF ROAD AND THEN TURN LEFT INTO TWEEDE STREET, TURN RIGHT INTO VILLAGE STREET, DROP OFF, PROCEED TO SUTHERLAND STREET, TURN RIGHT INTO RANDFONTEIN STATION MAIN TAXI RANK, DROP OFF AND LOAD. RETURN THE SAME ROUTE
- 7.1.1.1 BEKKERSDAL MAIN TAXI RANK KHOMO-EA-HLABA (Origin), RANDFONTEIN STATION MAIN TAXI RANK (Destination) - GPWRDMGWTS0525(1000141001G110050398)FROM KHOMO-EA-HLABA STREET, LOAD, TURN RIGHT INTO R28 TO RANDFONTEIN, PROCEED TO PELZVALLEY ROAD, DROP OFF AND PICK UP ALONG THE ROAD, PROCEED TO SEGAETSHO ROAD, DROP OFF AND PICK UP, PROCEED TO NGQONYELA STREET, DROP OFF AND PICK UP, PROCEED TO FOUR WAY STOP, DROP OFF, PROCEED TO RANDFONTEIN MAIN REEF ROAD, TURN LEFT INTO TWEEDE STREET, AND TURN RIGHT INTO VILLAGE STREET, DROP OFF, PROCEED TO SUTHERLAND STREET, TURN LEFT AND ENTER RANDFONTEIN STATION MAIN TAXI RANK, DROP OFF AND LOAD AND RETURN SAME ROUTE.
- 7.1.1.1 WESTONARIA MAIN TAXI RANK (DAVIES STREET) (Origin), ELISBURG MINE TAXI RANK (Destination) -GPWRDMGWTS0509(1000VO1001GW00050402)FROM WESTONARIA DAVIES STREET RANK, LOAD, PROCEED INTO PRESIDENT STREET, PROCEED INTO VAN RIEBEECK STREET, PROCEED INTO NEPTUNUS STREET, THEN TURN RIGHT INTO R28, PROCEED PASS FOUR WAY STOP, DROP OFF AND PICK UP ALONG R28, PROCEED INTO R28 ROAD LEADING TO VEREENIGING, THEN TURN RIGHT INTO A PRIVATE ROAD PASSING HILLSHAVEN, DROP OFF AND PICK UP, THEN PROCEED INTO D1520 ROAD, TURN LEFT INTO A PRIVATE ROAD LEADING TO ELISBURG MINE TAXI RANK. DROP OFF AND LOAD AND RETURN THE SAME ROUTE.

- 7.1.1.2 BEKKERSDAL MAIN TAXI RANK KHOMO-EA-HLABA (Origin), WESTERN AREAS MINE MAIN TAXI RANK (Destination) - GPWRDMGWTS0538(1000VO1001GV00050401)FROM BEKKERSDAL MAIN TAXI RANK, LOAD, TURN LEFT INTO KHOMO-EA-HLABA STREET, TURN LEFT INTO R28, PROCEED PAST SIMUNYE SETTLEMENT, TURN LEFT INTO N12, THEN TURN RIGHT INTO PRIVATE ROAD LEADING TO WESTERN AREAS MINE TAXI RANK, DROP OFF AND LOAD. AND RETURN THE SAME ROUTE
- 7.1.1.2 WESTONARIA MAIN TAXI RANK (DAVIES STREET) (Origin), LEEUDOORN MINE TAXI RANK (Destination) -GPWRDMGWTS0512(1000VO1001GY00050399)FROM WESTONARIA DAVIES STREET MAIN RANK, LOAD, TURN LEFT INTO PRESIDENT STEIN STREET, PROCEED AND TURN RIGHT INTO VAN BIEBEEK STREET, TURN RIGHT INTO JAN BLIGNAUT ROAD, PROCEED AND JOIN N12 LEADING TO POTCEFSTROOM, THEN TURN LEFT INTO A PRIVATE ROAD, DROP OFF AND LOAD, PROCEED PASS GLENHARVIE, THEN TURN RIGHT INTO A PRIVATE ROAD LEADING TO LEEUDORN MINE TAXI RANK, DROP OFF AND LOAD AND RETURN THE SAME ROUTE
- 7.1.1.2 WESTONARIA MAIN TAXI RANK (DAVIES STREET) (Origin), POORTJIE MAIN TAXI RANK (Destination) -GPWRDMGWTS0515(1000VO1001H000050400)FROM WESTONARIA DAVIES STREET RANK, LOAD, PROCEED INTO PRESIDENT STREET, PROCEED INTO NEPTUNUS STREET, THEN TURN RIGHT INTO R28, PROCEED PASS FOUR WAY STOP, ALONG R28 DROP OFF, PROCEED TO ENGEN GARAGE DROP OFF AND PICK UP, PROCEED TO JACHFONTEIN, DROP OFF AND PICK UP, PROCEED AND TURN LEFT INTO A ROAD LEADING TO POORTJIE MAIN RANK, DROP OFF AND LOAD AND RETURN THE SAME ROUTE
- 7.1.1.2 WESTONARIA MAIN TAXI RANK (DAVIES STREET) (Origin), LENASIA & BARA STATION MAIN TAXI RANK (TRADE ROUTE MALL) (Destination) - GPWRDMGWTS0522(1000VO1001H300050403)FROM WESTONARIA DAVIES STREET RANK, LOAD, PROCEED INTO PRESIDENT STREET, PROCEED INTO VAN RIEBEECK STREET, PROCEED INTO NEPUTUNUS STREET, TURN RIGHT INTO R28, THEN LEFT INTO N12, PROCEED TO ZUURBEKOM GARAGE, DROP OFF AND LOAD, PROCEED INTO R558, LEADING TO LENASIA, PROCEED OVER THE RAILWAY CROSSING, PROCEED TO TRADE ROUTE MALL MAIN RANK, DROP OFF BACK, RETURN BACK TO N12 LEADING TO JOHANNESBURG, THEN TURN LEFT INTO OLD POTCHEFSTROOM ROAD, PROCEED TO PROTEA GARDEN MALL, DROP OFF, PROCEED TO MOROKA POLICE STATION, DROP OFF ALONG THE ROAD, PROCEED TO PIMVILLE, DROP OFF ALONG THE ROAD, PROCEED TO BARAGWANATH TAXI RANK, DROP OFF AND LOAD.

AND RETURN THE SAME ROUTE

- 7.1.1.2 WESTONARIA MAIN TAXI RANK (DAVIES STREET) (Origin), KLOOF MINE TAXI RANK (Destination) -GPWRDMGWTS0510(1000VO1001GX00050404)FROM WESTONARIA DAVIES STREET TAXI RANK, LOAD, TURN LEFT INTO PRESIDENT STYN STREET, TURN RIGHT INTO VAN RIEBEECK STREET, TURN RIGHT INTO JAN BLIGNAUT STREET, THEN TURN RIGHT INTO N12 LEADING TO POTCHEFSTROOM, THEN TURN LEFT INTO A PRIVATE ROAD, DROP OFF AND PICK UP, TURN LEFT INTO BURNSKLOOF DRIVE, DROP OFF NEXT TO TOTAL GARAGE, PROCEED AND TURN LEFT INTO WATERKLOOF STREET, PROCEED PASS FOURWAY STOP, TURN RIGHT INTO BLOMSKLOOF DRIVE, PROCEED AND DROP OFF AND PICK UP AT SPAR, PROCEED AND TURN RIGHT INTO BLOMSKLOOF STREET, DROP OFF, PROCEED AND TURN LEFT INTO PROTEA AVENUE, DROP OFF, TURN BACK AT PINE STREET AND RETURN ALONG PROTEA AVENUE, TURN LEFT INTO GLENHARVIE ROAD, PROCEED PASS KLOOF MINE MAIN OFFICES, PROCEED AND TURN LEFT TO THE KLOOF OLD POST OFFICES, PROCEED AND TURN RIGHT INTO THE MINE MAIN GATE, PROCEED INTO THE MINE TAXI RANK, DROP OFF AND LOAD.RETURN THE SAME ROUTE
- 7.1.1.2 WESTONARIA MAIN TAXI RANK (EDWARD STREET) (Origin), COOKE 3 MINE TAXI RANK (Destination) -GPWRDMGWTS0527(1001GU1001HB10050405)FROM WESTONARIA EDWARD STREET MAIN TAXI RANK, LOAD, TURN RIGHT FORBES STREET, PROCEED AND TURN LEFT INTO VAN REEBIEK STREET, TURN LEFT INTO NEPTUNUS STREET, TURN RIGHT INTO R28, TURN LEFT INTO N12, PROCEED PASS SIMUNYE EXT 4, TURN LEFT INTO COOK SECTION PRIVATE RD, PROCEED ACROSS RAILWAY LINE, PROCEED AND ENTER COOK 3 MINE TAXI RANK, DROP OFF AND LOAD. RETURN THE SAME ROUTE
- 7.1.1.2 WESTONARIA MAIN TAXI RANK (DAVIES STREET) (Origin), VENTERSPOST AND TOWNSHIP PICK UP POINT NEXT TO POST OFFICE (Destination) - GPWRDMGWTS0520(1001GU1001H100050406)FROM WESTONARIA FORBES RANK, LOAD, TURN LEFT INTO FORBES STREET, THEN LEFT INTO CONDRINGTON STREET, THEN RIGHT OVER THE RAILWAY CROSSING, PROCEED AND TURN LEFT INTO VANDERBIJL STREET, PROCEED STRAIGHT TO VENTERPOST MINE, DROP OFF AND LOAD, THEN PROCEED TO VENTERPOST TOWNSHIP, DROP OFF AND LOAD. AND RETURN THE SAME ROUTE.

- 7.1.1.2 WESTONARIA MAIN TAXI RANK (DAVIES STREET) (Origin), RANDFONTEIN STATION MAIN TAXI RANK (Destination) - GPWRDMGWTS0526(1001GT1001G110050407)FROM FORBES STREET TAXI RANK, LOAD, PROCEED INTO FORBES STREET, PROCEED INTO BOTHA STREET, PROCEED UP TO EDWARDS STREET, TURN RIGHT INTO R28, PROCEED TO PEZVALLEY ROAD, DROP OFF, PROCEED TO SEGAETSHO ROAD DROP OFF, PROCEED TO NGQONYELA STREET, DROP OFF, PROCEED TO FOUR-WAY STOP, DROP OFF, PROCEED TO MAIN REEF ROAD IN RANDFONTEIN, TURN LEFT INTO TWEEDE STREET, TURN RIGHT INTO VILLAGE STREET, DROP OFF, PROCEED TO SUTHERLAND STREET, TURN LEFT INTO RANDFONTEIN STATION TAXI RANK, DROP OFF AND LOAD AND RETURN THE SAME ROUTE.
- 7.1.1.2 BEKKERSDAL MAIN TAXI RANK KHOMO-EA-HLABA (Origin), LEEUDOORN MINE TAXI RANK (Destination) -GPWRDMGWTS0511(1001H51001GY00051613)FROM BEKKERSDAL MAIN TAXI RANK, LOAD, TURN RIGHT INTO KHOMO-EA-HLABA STREET, PROCEED TO R28 ROAD, TURN LEFT INTO R28, THEN TURN RIGHT INTO N12, LEADING TO POTCHEFSTROOM, THEN TURN LEFT INTO A PRIVATE ROAD, DROP OFF AND LOAD, PROCEED PASS GLENHARVIE, THEN TURN RIGHT INTO A PRIVATE ROAD LEADING TO LEEUDORN MINE TAXI RANK DROP OFF AND LOAD AND RETURN THE SAME ROUTE.
- 7.1.1.2 WESTONARIA MAIN TAXI RANK (DAVIES STREET) (Origin), CARLETONVILLE MAIN TAXI RANK (Destination) -GPWRDMGWTS0528(1000VO10000M10051617)FROM DAVIES STREET TAXI RANK, LOAD, PROCEED INTO ALLEN STREET, TURN RIGHT INTO BOTHA STREET, TURN LEFT INTO LIBANON GOLD MINE PRIVATE ROAD, THEN TURN RIGHT INTO N12 (JOHANNESBURG-POTCHEFSTROOM ROAD), THEN TURN RIGHT INTO R501, PROCEED PASS COROBRICK, DROP OFF, PROCEED TO EAST-DRIEFONTEIN ROAD, DROP OFF, PROCEED TO WEST-DRIEFONTEIN ROAD, DROP OFF, PROCEED TO FOUR WAY STOP, TURN INTO AGNEW STREET, PROCEED OVER RAILWAY LINE INTO AGATE STREET,PROCEED PASS ANNAN ROAD, THEN TURN INTO ONYX AVENUE, THEN TURN LEFT INTO CARLETONVILLE TAXI RANK, DROP OFF AND LOAD. AND BACK SAME ROUTE.
- 7.1.1.3 WESTONARIA MAIN TAXI RANK (DAVIES STREET) (Origin), LIBANON MINE TAXI RANK (Destination) -GPWRDMGWTS0514(1000VO1001GZ00051614)FROM WESTONARIA DAVIES STREET TAXI RANK, LOAD, TURN LEFT INTO PRESIDENT STYN STREET, TURN RIGHT INTO BOTHA STREET WHICH JOINS BRIDGES STREET, THEN PROCEED STRAIGHT TO LIBANON MINE TAXI RANK. DROP OFF AND LOAD. AND RETURN THE SAME ROUTE
- 7.1.1.3 BEKKERSDAL MAIN TAXI RANK KHOMO-EA-HLABA (Origin), LIBANON MINE TAXI RANK (Destination) -GPWRDMGWTS0513(1001H51001GZ00050376)FROM BEKEKRSDAL MAIN RANK, LOAD, TURN LEFT INTO KHOMO-EA-HLABA STREET, PROCEED TO R28 ROAD,TURN LEFT INTO R28, TURN RIGHT INTO VANDERBIJL STREET, TURN LEFT AND PROCEED OVER THE RAIL-WAY CROSSING,THEN TURN RIGHT AND LEFT THEN PROCEED STRAIGHT AND TURN RIGHT INTO BRIDGES STREET, PROCEED STRAIGHT TO LIBANON MINE TAXI RANK, DROP OFF AND LOAD RETURN USING SAME ROUTE BACK TO BEKKERSDAL
- 7.1.1.3 BEKKERSDAL MAIN TAXI RANK KHOMO-EA-HLABA (Origin), POORTJIE MAIN TAXI RANK (Destination) -GWRDMGWTS0539(1001H51001H000050377)FROM BEKKERSDAL KHOMO-EA-HLABA TAXI RANK, LOAD, TURN LEFT INTO KHOMO-EA-HLABA STREET, PROCEED AND TURN LEFT INTO R28, PROCEED PASS FOURWAY STOP (JHB-POTCH), PROCEED ON R28 AND ENTER POORTJIE MAIN TAXI RANK, DROP OFF AND LOAD AND BACK USING SAME ROUTE TO BEKKERSDAL VIA WESTONARIA
- 7.1.1.3 BEKKERSDAL MAIN TAXI RANK KHOMO-EA-HLABA (Origin), ELISBURG MINE TAXI RANK (Destination) -GPWRDMGWTS0518(1000141001GW00050379)FROM BEKKERSDAL MAIN RANK INTO KHOMO-EA-HLABA STREET, LOAD; PROCEED TO R28 ROAD, TURN LEFT INTO R28, THEN PROCEED STRAIGHT AND CROSS THE FOUR WAY STOP, DROP OFF AND PICK UP, THEN TURN RIGHT INTO A ROAD WHICH PASSES HILLSHAVEN, THEN TURN LEFT INTO A ROAD LEADING TOWARD THE MINE AND TURN LEFT INTO A PRIVATE MINE ROAD LEADING TO ELISBURG MINE RANK AND RETURN THE SAME ROUTE
- 7.1.1.3 BEKKERSDAL MAIN TAXI RANK KHOMO-EA-HLABA (Origin), KLOOF MINE TAXI RANK (Destination) -GPWRDMGWTS0519(1001H51001GX00050378)FROM BEKKERSDAL MAIN RANK INTO KHOMO-EA-HLABA STREET, LOAD, TURN LEFT INTO R28, PROCEED PAST SIMUNYE SETTLEMENT INTO FOURWAY STOP, THEN TURN RIGHT INTO N12, PROCEED TILL PROTEA, DROP OFF AND LOAD ALONG THE ROAD, PROCEED TILL LIBANON PRIVATE ROAD, DROP OFF AND PICK UP ALONG THE ROAD, PROCEED AND TURN LEFT INTO GLENHARVIE PRIVATE ROAD, PROCEED AND TURN LEFT INTO BARNSKLOOF DRIVE, DROP OFF AND PICK UP NEXT TO TOTAL GARAGE, PROCEED AND DROP OFF ALONG THE ROAD TILL STOP SIGN, THEN TURN LEFT INTO WATERSKLOOF STREET, PROCEED PASSING FOUR-WAY STOP, TURN RIGHT INTO BLOMSKLOOF STREET, DROP OFF AND PICK UP AT SPAR, PROCEED AND TURN RIGHT INTO DEVILLIERS KLOOF STREET, DROP OFF AND PICK UP TILL T-JUNCTION, TURN LEFT INTO PROTEA STREET, PROCEED AND DROP OFF/PICK UP TILL PINE STREET AND RETURN THE SAME ROUTE, TURN LEFT INTO GLENHARVIE/KLOOF PRIVATE ROAD,

PROCEED PASS KLOOF MINE OFFICES, DROP OFF AND PICK UP ALONG THE ROAD, PROCEED TO THREE WAY STOP AND TURN LEFT INTO KLOOF MINE TAXI RANK, DROP OFF AND LOAD AND BACK THE SAME ROUTE.

1) AOGPGP0110021 2) Z MZONYANA 680913 2	5749081 3) 3024 DLAMINI STREET, BEKKERSDAL, BEKKERSDAL, 1779 GREATER WESTONARIA TRANSPORT SERVICES
 4) not available New OL 6) 	5) 1 x 14 (Seating) Gazette Number: WR30 (18 Apr 2012)

7.1.) Proposed List of Routes

7.1.1.) Minibus taxi-type service

- 7.1.1.1. BEKKERSDAL MAIN TAXI RANK KHOMO-EA-HLABA (Origin), POORTJIE MAIN TAXI RANK (Destination) -GWRDMGWTS0539(1001H51001H000050377)FROM BEKKERSDAL KHOMO-EA-HLABA TAXI RANK, LOAD, TURN LEFT INTO KHOMO-EA-HLABA STREET, PROCEED AND TURN LEFT INTO R28, PROCEED PASS FOURWAY STOP (JHB-POTCH), PROCEED ON R28 AND ENTER POORTJIE MAIN TAXI RANK, DROP OFF AND LOAD AND BACK USING SAME ROUTE TO BEKKERSDAL VIA WESTONARIA
- 7.1.1.2. BEKKERSDAL MAIN TAXI RANK KHOMO-EA-HLABA (Origin), ELISBURG MINE TAXI RANK (Destination) -GPWRDMGWTS0518(1000141001GW00050379)FROM BEKKERSDAL MAIN RANK INTO KHOMO-EA-HLABA STREET, LOAD; PROCEED TO R28 ROAD, TURN LEFT INTO R28, THEN PROCEED STRAIGHT AND CROSS THE FOUR WAY STOP, DROP OFF AND PICK UP, THEN TURN RIGHT INTO A ROAD WHICH PASSES HILLSHAVEN, THEN TURN LEFT INTO A ROAD LEADING TOWARD THE MINE AND TURN LEFT INTO A PRIVATE MINE ROAD LEADING TO ELISBURG MINE RANK AND RETURN THE SAME ROUTE
- 7.1.1.3. BEKKERSDAL MAIN TAXI RANK KHOMO-EA-HLABA (Origin), LIBANON MINE TAXI RANK (Destination) -GPWRDMGWTS0513(1001H51001GZ00050376)FROM BEKEKRSDAL MAIN RANK, LOAD, TURN LEFT INTO KHOMO-EA-HLABA STREET, PROCEED TO R28 ROAD, TURN LEFT INTO R28, TURN RIGHT INTO VANDERBIJL STREET, TURN LEFT AND PROCEED OVER THE RAIL-WAY CROSSING, THEN TURN RIGHT AND LEFT THEN PROCEED STRAIGHT AND TURN RIGHT INTO BRIDGES STREET, PROCEED STRAIGHT TO LIBANON MINE TAXI RANK, DROP OFF AND LOAD RETURN USING SAME ROUTE BACK TO BEKKERSDAL
- 7.1.1.4. BEKKERSDAL MAIN TAXI RANK KHOMO-EA-HLABA (Origin), KLOOF MINE TAXI RANK (Destination) -GPWRDMGWTS0519(1001H51001GX00050378)FROM BEKKERSDAL MAIN RANK INTO KHOMO-EA-HLABA STREET, LOAD, TURN LEFT INTO R28, PROCEED PAST SIMUNYE SETTLEMENT INTO FOURWAY STOP, THEN TURN RIGHT INTO N12, PROCEED TILL PROTEA, DROP OFF AND LOAD ALONG THE ROAD, PROCEED TILL LIBANON PRIVATE ROAD, DROP OFF AND PICK UP ALONG THE ROAD, PROCEED AND TURN LEFT INTO GLENHARVIE PRIVATE ROAD, PROCEED AND TURN LEFT INTO BARNSKLOOF DRIVE, DROP OFF AND PICK UP NEXT TO TOTAL GARAGE, PROCEED AND DROP OFF ALONG THE ROAD TILL STOP SIGN, THEN TURN LEFT INTO WATERSKLOOF STREET, PROCEED PASSING FOUR-WAY STOP, TURN RIGHT INTO BLOMSKLOOF STREET, DROP OFF AND PICK UP AT SPAR, PROCEED AND TURN RIGHT INTO DEVILLIERS KLOOF STREET, DROP OFF AND PICK UP TILL T-JUNCTION, TURN LEFT INTO PROTEA STREET, PROCEED AND DROP OFF/PICK UP TILL PINE STREET AND RETURN THE SAME ROUTE, TURN LEFT INTO GLENHARVIE/KLOOF PRIVATE ROAD, PROCEED PASS KLOOF MINE OFFICES, DROP OFF AND PICK UP ALONG THE ROAD, PROCEED TO THREE WAY STOP AND TURN LEFT INTO KLOOF MINE TAXI RANK, DROP OFF AND LOAD AND BACK THE SAME ROUTE.
- 7.1.1.5. BEKKERSDAL MAIN TAXI RANK KHOMO-EA-HLABA (Origin), LEEUDOORN MINE TAXI RANK (Destination) -GPWRDMGWTS0511(1001H51001GY00051613)FROM BEKKERSDAL MAIN TAXI RANK, LOAD, TURN RIGHT INTO KHOMO-EA-HLABA STREET, PROCEED TO R28 ROAD, TURN LEFT INTO R28, THEN TURN RIGHT INTO N12, LEADING TO POTCHEFSTROOM, THEN TURN LEFT INTO A PRIVATE ROAD, DROP OFF AND LOAD, PROCEED PASS GLENHARVIE, THEN TURN RIGHT INTO A PRIVATE ROAD LEADING TO LEEUDORN MINE TAXI RANK DROP OFF AND LOAD AND RETURN THE SAME ROUTE.
- 7.1.1.6. WESTONARIA MAIN TAXI RANK (DAVIES STREET) (Origin), CARLETONVILLE MAIN TAXI RANK (Destination) -GPWRDMGWTS0528(1000VO10000M10051617)FROM DAVIES STREET TAXI RANK, LOAD, PROCEED INTO ALLEN STREET, TURN RIGHT INTO BOTHA STREET, TURN LEFT INTO LIBANON GOLD MINE PRIVATE ROAD, THEN TURN RIGHT INTO N12 (JOHANNESBURG-POTCHEFSTROOM ROAD), THEN TURN RIGHT INTO R501, PROCEED PASS COROBRICK, DROP OFF, PROCEED TO EAST-DRIEFONTEIN ROAD, DROP OFF, PROCEED TO WEST-DRIEFONTEIN ROAD, DROP OFF, PROCEED TO FOUR WAY STOP, TURN INTO AGNEW STREET,

PROCEED OVER RAILWAY LINE INTO AGATE STREET, PROCEED PASS ANNAN ROAD, THEN TURN INTO ONYX AVENUE, THEN TURN LEFT INTO CARLETONVILLE TAXI RANK, DROP OFF AND LOAD. AND BACK SAME ROUTE.

- 7.1.1.7. WESTONARIA MAIN TAXI RANK (DAVIES STREET) (Origin), LIBANON MINE TAXI RANK (Destination) -GPWRDMGWTS0514(1000VO1001GZ00051614)FROM WESTONARIA DAVIES STREET TAXI RANK, LOAD, TURN LEFT INTO PRESIDENT STYN STREET, TURN RIGHT INTO BOTHA STREET WHICH JOINS BRIDGES STREET, THEN PROCEED STRAIGHT TO LIBANON MINE TAXI RANK. DROP OFF AND LOAD. AND RETURN THE SAME ROUTE
- 7.1.1.8. WESTONARIA MAIN TAXI RANK (DAVIES STREET) (Origin), VENTERSPOST AND TOWNSHIP PICK UP POINT NEXT TO POST OFFICE (Destination) - GPWRDMGWTS0520(1001GU1001H100050406)FROM WESTONARIA FORBES RANK, LOAD, TURN LEFT INTO FORBES STREET, THEN LEFT INTO CONDRINGTON STREET, THEN RIGHT OVER THE RAILWAY CROSSING, PROCEED AND TURN LEFT INTO VANDERBIJL STREET, PROCEED STRAIGHT TO VENTERPOST MINE, DROP OFF AND LOAD, THEN PROCEED TO VENTERPOST TOWNSHIP, DROP OFF AND LOAD. AND RETURN THE SAME ROUTE.
- 7.1.1.9. WESTONARIA MAIN TAXI RANK (DAVIES STREET) (Origin), RANDFONTEIN STATION MAIN TAXI RANK (Destination) - GPWRDMGWTS0526(1001GT1001G110050407)FROM FORBES STREET TAXI RANK, LOAD, PROCEED INTO FORBES STREET, PROCEED INTO BOTHA STREET, PROCEED UP TO EDWARDS STREET, TURN RIGHT INTO R28, PROCEED TO PEZVALLEY ROAD, DROP OFF, PROCEED TO SEGAETSHO ROAD DROP OFF, PROCEED TO NGQONYELA STREET, DROP OFF, PROCEED TO FOUR-WAY STOP, DROP OFF, PROCEED TO MAIN REEF ROAD IN RANDFONTEIN, TURN LEFT INTO TWEEDE STREET, TURN RIGHT INTO VILLAGE STREET, DROP OFF, PROCEED TO SUTHERLAND STREET, TURN LEFT INTO RANDFONTEIN STATION TAXI RANK, DROP OFF AND LOAD AND RETURN THE SAME ROUTE.
- 7.1.1.1 WESTONARIA MAIN TAXI RANK (DAVIES STREET) (Origin), KLOOF MINE TAXI RANK (Destination) -GPWRDMGWTS0510(1000VO1001GX00050404)FROM WESTONARIA DAVIES STREET TAXI RANK, LOAD, TURN LEFT INTO PRESIDENT STYN STREET, TURN RIGHT INTO VAN RIEBEECK STREET, TURN RIGHT INTO JAN BLIGNAUT STREET, THEN TURN RIGHT INTO N12 LEADING TO POTCHEFSTROOM, THEN TURN LEFT INTO A PRIVATE ROAD, DROP OFF AND PICK UP, TURN LEFT INTO BURNSKLOOF DRIVE, DROP OFF NEXT TO TOTAL GARAGE, PROCEED AND TURN LEFT INTO WATERKLOOF STREET, PROCEED PASS FOURWAY STOP, TURN RIGHT INTO BLOMSKLOOF DRIVE, PROCEED AND DROP OFF AND PICK UP AT SPAR, PROCEED AND TURN RIGHT INTO BLOMSKLOOF STREET, DROP OFF, PROCEED AND TURN LEFT INTO PROTEA AVENUE, DROP OFF, TURN BACK AT PINE STREET AND RETURN ALONG PROTEA AVENUE, TURN LEFT INTO GLENHARVIE ROAD, PROCEED PASS KLOOF MINE MAIN OFFICES, PROCEED AND TURN LEFT INTO HE KLOOF OLD POST OFFICES, PROCEED AND TURN RIGHT INTO THE MINE TAXI RANK, DROP OFF AND LOAD.RETURN THE SAME ROUTE
- 7.1.1.1 WESTONARIA MAIN TAXI RANK (EDWARD STREET) (Origin), COOKE 3 MINE TAXI RANK (Destination) -GPWRDMGWTS0527(1001GU1001HB10050405)FROM WESTONARIA EDWARD STREET MAIN TAXI RANK, LOAD, TURN RIGHT FORBES STREET, PROCEED AND TURN LEFT INTO VAN REEBIEK STREET, TURN LEFT INTO NEPTUNUS STREET, TURN RIGHT INTO R28, TURN LEFT INTO N12, PROCEED PASS SIMUNYE EXT 4, TURN LEFT INTO COOK SECTION PRIVATE RD, PROCEED ACROSS RAILWAY LINE, PROCEED AND ENTER COOK 3 MINE TAXI RANK, DROP OFF AND LOAD. RETURN THE SAME ROUTE
- 7.1.1.1 WESTONARIA MAIN TAXI RANK (DAVIES STREET) (Origin), LENASIA & BARA STATION MAIN TAXI RANK (TRADE ROUTE MALL) (Destination) GPWRDMGWTS0522(1000VO1001H300050403)FROM WESTONARIA DAVIES STREET RANK, LOAD, PROCEED INTO PRESIDENT STREET, PROCEED INTO VAN RIEBEECK STREET, PROCEED INTO NEPUTUNUS STREET, TURN RIGHT INTO R28, THEN LEFT INTO N12, PROCEED TO ZUURBEKOM GARAGE, DROP OFF AND LOAD, PROCEED INTO R558, LEADING TO LENASIA, PROCEED OVER THE RAILWAY CROSSING, PROCEED TO TRADE ROUTE MALL MAIN RANK, DROP OFF BACK, RETURN BACK TO N12 LEADING TO JOHANNESBURG, THEN TURN LEFT INTO OLD POTCHEFSTROOM ROAD, PROCEED TO PROTEA GARDEN MALL, DROP OFF, PROCEED TO MOROKA POLICE STATION, DROP OFF ALONG THE ROAD, PROCEED TO PIMVILLE, DROP OFF ALONG THE ROAD , PROCEED TO BARAGWANATH TAXI RANK, DROP OFF AND LOAD. AND RETURN THE SAME ROUTE
- 7.1.1.1 BEKKERSDAL MAIN TAXI RANK KHOMO-EA-HLABA (Origin), WESTERN AREAS MINE MAIN TAXI RANK (Destination) - GPWRDMGWTS0538(1000VO1001GV00050401)FROM BEKKERSDAL MAIN TAXI RANK, LOAD, TURN LEFT INTO KHOMO-EA-HLABA STREET, TURN LEFT INTO R28, PROCEED PAST SIMUNYE SETTLEMENT, TURN LEFT INTO N12, THEN TURN RIGHT INTO PRIVATE ROAD LEADING TO WESTERN AREAS MINE TAXI RANK, DROP OFF AND LOAD.

AND RETURN THE SAME ROUTE

- 7.1.1.1 WESTONARIA MAIN TAXI RANK (DAVIES STREET) (Origin), POORTJIE MAIN TAXI RANK (Destination) -GPWRDMGWTS0515(1000VO1001H000050400)FROM WESTONARIA DAVIES STREET RANK, LOAD, PROCEED INTO PRESIDENT STREET, PROCEED INTO NEPTUNUS STREET, THEN TURN RIGHT INTO R28, PROCEED PASS FOUR WAY STOP, ALONG R28 DROP OFF, PROCEED TO ENGEN GARAGE DROP OFF AND PICK UP, PROCEED TO JACHFONTEIN, DROP OFF AND PICK UP, PROCEED AND TURN LEFT INTO A ROAD LEADING TO POORTJIE MAIN RANK, DROP OFF AND LOAD AND RETURN THE SAME ROUTE
- 7.1.1.1 WESTONARIA MAIN TAXI RANK (DAVIES STREET) (Origin), ELISBURG MINE TAXI RANK (Destination) -GPWRDMGWTS0509(1000VO1001GW00050402)FROM WESTONARIA DAVIES STREET RANK, LOAD, PROCEED INTO PRESIDENT STREET, PROCEED INTO VAN RIEBEECK STREET, PROCEED INTO NEPTUNUS STREET, THEN TURN RIGHT INTO R28, PROCEED PASS FOUR WAY STOP, DROP OFF AND PICK UP ALONG R28, PROCEED INTO R28 ROAD LEADING TO VEREENIGING, THEN TURN RIGHT INTO A PRIVATE ROAD PASSING HILLSHAVEN, DROP OFF AND PICK UP, THEN PROCEED INTO D1520 ROAD, TURN LEFT INTO A PRIVATE ROAD LEADING TO ELISBURG MINE TAXI RANK. DROP OFF AND LOAD AND RETURN THE SAME ROUTE.
- 7.1.1.1 BEKKERSDAL MAIN TAXI RANK KHOMO-EA-HLABA (Origin), RANDFONTEIN STATION MAIN TAXI RANK (Destination) - GPWRDMGWTS0525(1000141001G110050398)FROM KHOMO-EA-HLABA STREET, LOAD, TURN RIGHT INTO R28 TO RANDFONTEIN, PROCEED TO PELZVALLEY ROAD, DROP OFF AND PICK UP ALONG THE ROAD, PROCEED TO SEGAETSHO ROAD, DROP OFF AND PICK UP, PROCEED TO NGQONYELA STREET, DROP OFF AND PICK UP, PROCEED TO FOUR WAY STOP, DROP OFF, PROCEED TO RANDFONTEIN MAIN REEF ROAD, TURN LEFT INTO TWEEDE STREET, AND TURN RIGHT INTO VILLAGE STREET, DROP OFF, PROCEED TO SUTHERLAND STREET, TURN LEFT AND ENTER RANDFONTEIN STATION MAIN TAXI RANK, DROP OFF AND LOAD AND RETURN SAME ROUTE.
- 7.1.1.1 WESTONARIA MAIN TAXI RANK (DAVIES STREET) (Origin), LEEUDOORN MINE TAXI RANK (Destination) -GPWRDMGWTS0512(1000VO1001GY00050399)FROM WESTONARIA DAVIES STREET MAIN RANK, LOAD, TURN LEFT INTO PRESIDENT STEIN STREET, PROCEED AND TURN RIGHT INTO VAN BIEBEEK STREET, TURN RIGHT INTO JAN BLIGNAUT ROAD, PROCEED AND JOIN N12 LEADING TO POTCEFSTROOM, THEN TURN LEFT INTO A PRIVATE ROAD, DROP OFF AND LOAD, PROCEED PASS GLENHARVIE, THEN TURN RIGHT INTO A PRIVATE ROAD LEADING TO LEEUDORN MINE TAXI RANK, DROP OFF AND LOAD AND RETURN THE SAME ROUTE
- 7.1.1.1 BEKKERSDAL MAIN TAXI RANK KHOMO-EA-HLABA (Origin), MACHAENENG TAXI RANK (Destination) -GPWRDMGWTS0547(1000141001H800050395)FROM BEKKERSDAL TAXI RANK, LOAD, TURN LEFT INTO KHOMO-EA-HLABA STREET, PROCEED AND TURN LEFT INTO R28 TO VEREENIGING, PROCEED AND PASS THE JHB-POTCH FOUR-WAY STOP. PROCEED ON R28 AND TURN LEFT INTO GOLDEN HIGHWAY, AND TURN RIGHT INTO EVATON. COLLECT HAWKERS FROM THE FOLLOWING ADDRESS – 293 AVENDAL RD, 276 BATES ROAD, 293 WEST ROAD, 380 AVONDAL ROAD, 277 AVONDAL RD BACK THE SAME ROUTE
- 7.1.1.1 WESTONARIA MAIN TAXI RANK (FORGES STREET) (Origin), RANDFONTEIN STATION MAIN TAXI RANK (Destination) - GPWRDMGWTS0501(1001GT1001G110050397)FROM WESTONARIA FORBES STREET MAIN TAXI RANK, LOAD, PROCEED INTO FORBES STREET, PROCEED INTO BOTHA STREET, PROCEED TO EDWARD STREET, PROCEED INTO R28, DROP-OFF AND LOAD NEXT TO SEGAETSHO ROAD, PROCEED TO NGQONYELA STREET, DROP -OFF AND PICK UP, PROCEED TO FOUR WAYS STOP, DROP OFF, PROCEED TO RANDFONTEIN MAIN REEF ROAD AND THEN TURN LEFT INTO TWEEDE STREET, TURN RIGHT INTO VILLAGE STREET, DROP OFF, PROCEED TO SUTHERLAND STREET, TURN RIGHT INTO RANDFONTEIN STATION MAIN TAXI RANK, DROP OFF AND LOAD. RETURN THE SAME ROUTE
- 7.1.1.2 BEKKERSDAL MAIN TAXI RANK KHOMO-EA-HLABA (Origin), JOHANNESBURG WANDERES MAIN RANK (Destination) - GPWRDMGWTS0524(1000141001H600050394)FROM BEKKERSDAL TAXI RANK, LOAD, PROCEED INTO KHOMO-EA-HLABA STREET, PROCEED PASS BEKKERSDAL WEST CLINIC UNTIL STOP SIGN, TURN RIGHT INTO R28. AT THE FOUR-WAY STOP, TURN LEFT INTO N12, PROCEED PASS ZUURBEKOM GARAGE, DROP OFF AND PICK UP, PROCEED TO LENZ N12 ROBOT, DROP OFF ALONG THE ROAD, PROCEED PASS THE SOWETO TURN-OFF, PROCEED ON N12, TURN LEFT INTO M2 EAST AND THEN TURN INTO RISSIK STREET. TURN RIGHT INTO BREE STREET AND THEN TURN LEFT INTO WANDERERS STREET, PROCEED AND ENTER WANDERES TAXI RANK. DROP OFF AND LOAD AND BACK THE SAME ROUTE.
- 7.1.1.2 BEKKERSDAL MAIN TAXI RANK KHOMO-EA-HLABA (Origin), WESTERN AREAS MINE MAIN TAXI RANK (Destination) - GPWRDMGWTS0517(1000141001GV00050391)FROM BEKKERSDAL MAIN RANK KHOMO-EA-HLABA STREET, LOAD,TURN LEFT INTO R28 PROCEED, PROCEED PAST SIMUNYE SETTLEMENT, PROCEED TO FOUR WAY STOP, DROP OFF AND LOAD THEN TURN LEFT INTO N12, THEN TURN RIGHT INTO A PRIVATE ROAD

LEADING STRAIGHT TO WESTERN AREAS MINE TAXI RANK, DROP OFF AND LOAD AND RETURN THE SAME ROUTE

- 7.1.1.2 BEKKERSDAL MAIN TAXI RANK KHOMO-EA-HLABA (Origin), CARLETONVILLE MAIN TAXI RANK (Destination) -GPWRDMGWTS0529(10001410000M10050393)FROM BEKKERSDAL TAXI RANK ON KHOMO-EA-HLABA STREET, LOAD, TURN LEFT INTO R28, PROCEED PAST SIMUNYE SETTLEMENT UNTIL FOURWAY STOP (JOHANNESBURG-POTCHEFSTROOM). TURN RIGHT INTO N12 WEST, PROCEED AND TURN RIGHT INTO R501, PROCEED TO COROBRICK, DROP OFF, PROCEED TO EAST-DRIEFONTEIN ROAD, DROP OFF, PROCEED TO WEST-DRIEFONTEIN ROAD, DROP OFF, PROCEED TO FOURWAY STOP, TURN RIGHT INTO AGNEW ROAD, PROCEED OVER RAILWAY LINE INTO AGATE STREET, PROCEED PASS ANNAN ROAD, THEN TURN INTO ONXY AVENUE, AND THEN TURN LEFT INTO CARLETONVILLE TAXI RANK, DROP OFF AND LOAD AND BACK THE SAME ROUTE
- 7.1.1.2 BEKKERSDAL MAIN TAXI RANK KHOMO-EA-HLABA (Origin), WESTONARIA MAIN TAXI RANK (EDWARD STREET) (Destination) - GPWRDMGWTS0505(1000141001GU00050392)FROM BEKKERSDAL MAIN TAXI RANK, LOAD, TURN RIGHT INTO KHOMO-EA-HLABA STREET, PROCEED AND TURN LEFT INTO R28, PROCEED AND TURN RIGHT INTO VAN DER BEIJL STREET. DROP OFF AND PICK UP, PROCEED TO GRINAKER, DROP OFF AND PICK UP, THEN TURN LEFT TO RAILWAY CROSSING, THEN TURN RIGHT INTO INDUSTRIAL AREA INTO DARFCALL STREET, PROCEED AND TURN LEFT INTO EDWARD AVENUE, PROCEED AND TURN RIGHT INTO THE WESTONARIA EDWARD STREET TAXI RANK. DROP OFF AND LOAD.

RETURN THE SAM EROUTE

ALTERNATIVELY: FROM R28, DROP OFF AT REAKAGA ROAD, PROCEED AND TURN BACK INTO EDWARD STREET, PROCEED ON EDWARD AND DROP OFF ALONG THE ROAD, PROCEED UNTIL YOU EBTER THE WESTONARION EDWARD STREET TAXI RANK

RETURN: TURN RIGHT INTO FORBES STREET, TURN LEFT INTO BOTHA STREET, TURN RIGHT INTO EDWARD STREET, AND PROCEED THROUGH THE SAME ROUTE TO BEKKERSDAL MAIN TAXI RANK.

- 7.1.1.2 BEKKERSDAL MAIN TAXI RANK KHOMO-EA-HLABA (Origin), COOKE 1, 2,3 & DOORNKOP MINE TAXI RANK (Destination) - GPWRDMGWTS0530(1000141001HA10050389)FROM BEKKERSDAL MAIN RANK, LOAD, TURN LEFT INTO KHOMO-EA-HLABA STREET, TURN LEFT INTO PANYA-PANYA STREET, THEN PROCEED TOWARDS THE NORTH-WEST, EXIT INTO THE ROAD BETWEEN R28 & R559, THEN TURN RIGHT INTO COOKE 2 MINE RANK, DROP OFF AND LOAD, PROCEED TO COOKE 3 MINE RANK, DROP OFF AND LOAD,PROCEED TO COOKE 1 MINE RANK, DROP OFF AND LOAD,RETURN BACK TO R559, PROCEED AND TURN LEFT INTO R558, PROCEED AND RETURN THE SAME ROUTE TO BEKKERSDAL
- 7.1.1.2 BEKKERSDAL MAIN TAXI RANK KHOMO-EA-HLABA (Origin), LENASIA & BARA MAIN TAXI RANK (STATRADE ROUTE MALL) (Destination) - GPWRDMGWTS0521(1000141001H200050390)FROM BEKKERSDAL MAIN RANK, RIGHT INTO KHOMO-EA-HLABA STREET, LOAD, THEN TURN LEFT INTO R28, THEN TURN LEFT INTO N12 LEADING TO JOHANNESBURG, THEN TURN RIGHT INTO R558 LEADING TO LENASIA, THEN TURN LEFT AND PROCEED OVER THE RAILWAY CROSSING, PROCEED TO MAIN RANK TRADE ROUTE MALL, DROP OFF, THEN BACK TO N12 LEADING TO JOHANNESBURG, THEN TURN LEFT INTO OLD POTCHEFSTROOM ROAD, STRAIGHT, PASS PROTEA GARDENS MALL, DROP OFF, PROCEED TO MOROKA POLICE STATION, DROP OFF ALONG THE ROAD, PROCEED TO PIMVILLE, DROP OFF, PROCEED TO BARAGWANATH TAXI RANK, DROP OFF AND LOAD AND RETURN THE SAME ROUTE.
- 7.1.1.2 BEKKERSDAL MAIN TAXI RANK KHOMO-EA-HLABA (Origin), VENTERSPOST AND TOWNSHIP PICK UP POINT NEXT TO POST OFFICE (Destination) - GPWRDMGWTS0532(1000141001H100050387)FROM BEKKERSDAL MAIN RANK, LOAD, TURN LEFT INTO KHOMO-EA-HLABA STREET, PROCEED STRAIGHT AND PASS THE R28, TURN RIGHT INTO A ROAD LEADING TO VENTERSPOST, PROCEED AND DROP OFF AT STOP SIGN, TURN RIGHT INTO VENTERSPOST PRIVATE ROAD, PROCEED AND ENTER VENTERSPOST TOWNSHIP TEMPORARY TAXI RANK NEXT TO POST OFFICE, DROP OFF AND LOAD. RETURN BACK THE SAME ROUTE
- 7.1.1.2 BEKKERSDAL MAIN TAXI RANK KHOMO-EA-HLABA (Origin), LERATON HOSPITAL TAXI RANK (Destination) -GPWRDMGWTS0531(1000141001H910050388)FROM BEKKERSDAL MAIN RANK, LOAD, TURN LEFT INTO KHOMO-EA-HLABA STREET, TURN LEFT INTO PANYA-PANYA STREET, PROCEED TO THE NORTH WEST EXIT, TURN RIGHT INTO THE ROAD BETWEEN R28 & R558, THEN STRAIGHT AND TURN LEFT INTO R559. THEN STRAIGHT AND PASS A FOURWAY STOP, AND LEFT INTO LERATONG HOSPITAL MAIN TAXI RANK, DROP OFF AND LOAD. AND RETURN SAME ROUTE
- 7.1.1.2 BEKKERSDAL MAIN TAXI RANK KHOMO-EA-HLABA (Origin), ELISBURG MINE TAXI RANK (Destination) -

GPWRDMGWTS0537(1000141001GW00050386)FROM BEKKERSDAL MAIN RANK, LOAD, TURN LEFT INTO KHOMO-EA-HLABA STREET, PROCEED AND TURN LEFT INTO R28,TURN RIGHT INTO N12, PROCEED STRAIGHT UNTIL TURNING RIGHT INTO ROAD PASSING HILLSHAVEN, TURN LEFT INTO ROAD LEADING TO ELISBURG MINE TAXI RANK, DROP OFF AND LOAD AND RETURN BACK TO BEKKERSDAL PASS WESTONARIA

- 7.1.1.2 BEKKERSDAL MAIN TAXI RANK KHOMO-EA-HLABA (Origin), KLOOF MINE TAXI RANK (Destination) -GWRDMGWTS0536(1000141001GX00050384)FROM BEKKERSDAL MAIN RANK, LOAD, TURN LEFT INTO KHOMO-EA-HLABA STREET, PROCEED AND TURN LEFT INTO R28, TURN RIGHT INTO N12, THEN TURN LEFT INTO ROAD PASSING GLENHARVIE, THEN TURN LEFT INTO PRIVATE ROAD LEADING STRAIGHT TO KLOOF MINE TAXI RANK, DROP OFF AND LOAD AND RETURN BACK SAME ROUTE
- 7.1.1.3 BEKKERSDAL MAIN TAXI RANK KHOMO-EA-HLABA (Origin), LIBANON MINE TAXI RANK (Destination) -GPWRDMGWTS0534(1000141001GZ00050383)FROM BEKEKRSDAL MAIN RANK, LOAD, TURN LEFT INTO KHOMO-EA-HLABA STREET, PROCEED AND TURN LEFT INTO R28, TURN RIGHT INTO VANDERBIJL STREET, TURN LEFT AND PROCEED OVER RAILWAY LINE, TURN RIGHT INTO BRIDGES STREET, THEN PROCEED STRAIGHT TO LIBANON MINE TAXI RANK, DROP OFF AND LOAD RETURN USING SAME ROUTE BACK TO BEKKERSDAL
- 7.1.1.3 BEKKERSDAL MAIN TAXI RANK KHOMO-EA-HLABA (Origin), CARLETONVILLE MAIN TAXI RANK (Destination) -GPWRDMGWTS0535(10001410000M10050385)FROM BEKKERSDAL MAIN RANK, LOAD, TURN LEFT INTO KHOMO-EA-HLABA STREET, PROCEED AND TURN LEFT INTO R28, PROCEED TILL FOUR-WAY STOP (JHB-POTCH), TURN RIGHT INTO N12 WEST, PROCEED AND TURN RIGHT INTO R501, PROCEED UNTIL FOUR-WAY STOP, TURN RIGHT INTO ADNEW STREET, PROCEED OVER RAILWAY LINE INTO AGATE STREET, PROCEED ACROSS ANNAN ROAD, PROCEED INTO ONXY AVENUE, THEN TURN LEFT INTO CARLETONVILLE TAXI RANK, DROP OFF AND LOAD AND BACK THE SAME ROUTE
- 7.1.1.3 WESTONARIA MAIN TAXI RANK (DAVIES STREET) (Origin), WESTERN AREAS MINE MAIN TAXI RANK (Destination) - GPWRDMGWTS0508(1000141001GV00050381)FROM WESTONARIA DAVIES STREET RANK, LOAD, PROCEED INTO PRESIDENT STREET, PROCEED INTO VAN RIEBECK STREET, PROCEED INTO NEPTUNUS STREET, THEN TURN RIGHT INTO R28, PROCEED AND TURN LEFT INTO N12, THEN TURN RIGHT INTO A PRIVATE ROAD LEADING STRAIGHT TO WESTERN AREAS MINE TAXI RANK, DROP OFF AND LOAD AND RETURN THE SAME ROUTE.
- 7.1.1.3 BEKKERSDAL MAIN TAXI RANK KHOMO-EA-HLABA (Origin), LEEUDOORN MINE TAXI RANK (Destination) -GPWRDMGWTS0533(1000141001GY00050382)FROM BEKKERSDAL MAIN RANK, LOAD, TURN LEFT INTO KHOMO-EA-HLABA STREET, PROCEED AND TURN LEFT INTO R28, THEN TURN RIGHT INTO N12, TURN LEFT INTO PRIVATE ROAD PASSING GLENHARVIE, THEN TURN RIGHT INTO LEEUDORN MINE TAXI RANK, DROP OFF AND LOAD. AND RETURN SAME ROUTE
- 7.1.1.3 BEKKERSDAL MAIN TAXI RANK KHOMO-EA-HLABA (Origin), POORTJIE MAIN TAXI RANK (Destination) -GPWRDMGWTS0516(1000141001H000050380)FROM BEKKERSDAL MAIN RANK KHOMO-EA-HLABA STREET, LOAD, TURN LEFT INTO R28, PROCEED PAST SIMUNYE SETTLEMENT, PROCEED PASS FOUR WAY STOP, PROCEED ALONG R28 TO ENGEN GARAGE, DROP OFF AND PICK UP, THEN PROCEED STRAIGHT ALONG A ROAD LEADING TO VEREENIGING THEN TURN LEFT INTO A ROAD LEADING TO POORTJIE TAXI RANK, DROP OFF AND LOAD AND RETURN THE SAME ROUTE.

1) AOGPGP0110033 2) T MENZIWA 7203255403084	3) P O BOX 1238, WESTONARIA, WESTONARIA, 1780
2	GREATER WESTONARIA TRANSPORT SERVICES
4) not available New OL	5) 1 x 14 (Seating)
6)	Gazette Number: WR30 (18 Apr 2012)

- 7.1.) Proposed List of Routes
- 7.1.1.) Minibus taxi-type service
- 7.1.1.1. BEKKERSDAL MAIN TAXI RANK KHOMO-EA-HLABA (Origin), POORTJIE MAIN TAXI RANK (Destination) -GPWRDMGWTS0516(1000141001H000050380)FROM BEKKERSDAL MAIN RANK KHOMO-EA-HLABA STREET, LOAD, TURN LEFT INTO R28, PROCEED PAST SIMUNYE SETTLEMENT, PROCEED PASS FOUR WAY STOP, PROCEED ALONG R28 TO ENGEN GARAGE, DROP OFF AND PICK UP, THEN PROCEED STRAIGHT ALONG A ROAD LEADING TO VEREENIGING THEN TURN LEFT INTO A ROAD LEADING TO POORTJIE TAXI RANK, DROP OFF AND LOAD AND RETURN THE SAME ROUTE.

- 7.1.1.2. BEKKERSDAL MAIN TAXI RANK KHOMO-EA-HLABA (Origin), LEEUDOORN MINE TAXI RANK (Destination) -GPWRDMGWTS0533(1000141001GY00050382)FROM BEKKERSDAL MAIN RANK, LOAD, TURN LEFT INTO KHOMO-EA-HLABA STREET, PROCEED AND TURN LEFT INTO R28, THEN TURN RIGHT INTO N12, TURN LEFT INTO PRIVATE ROAD PASSING GLENHARVIE, THEN TURN RIGHT INTO LEEUDORN MINE TAXI RANK, DROP OFF AND LOAD. AND RETURN SAME ROUTE
- 7.1.1.3. WESTONARIA MAIN TAXI RANK (DAVIES STREET) (Origin), WESTERN AREAS MINE MAIN TAXI RANK (Destination) - GPWRDMGWTS0508(1000141001GV00050381)FROM WESTONARIA DAVIES STREET RANK, LOAD, PROCEED INTO PRESIDENT STREET, PROCEED INTO VAN RIEBECK STREET, PROCEED INTO NEPTUNUS STREET, THEN TURN RIGHT INTO R28, PROCEED AND TURN LEFT INTO N12, THEN TURN RIGHT INTO A PRIVATE ROAD LEADING STRAIGHT TO WESTERN AREAS MINE TAXI RANK, DROP OFF AND LOAD AND RETURN THE SAME ROUTE.
- 7.1.1.4. BEKKERSDAL MAIN TAXI RANK KHOMO-EA-HLABA (Origin), CARLETONVILLE MAIN TAXI RANK (Destination) -GPWRDMGWTS0535(10001410000M10050385)FROM BEKKERSDAL MAIN RANK, LOAD, TURN LEFT INTO KHOMO-EA-HLABA STREET, PROCEED AND TURN LEFT INTO R28, PROCEED TILL FOUR-WAY STOP (JHB-POTCH), TURN RIGHT INTO N12 WEST, PROCEED AND TURN RIGHT INTO R501, PROCEED UNTIL FOUR-WAY STOP, TURN RIGHT INTO ADNEW STREET, PROCEED OVER RAILWAY LINE INTO AGATE STREET, PROCEED ACROSS ANNAN ROAD, PROCEED INTO ONXY AVENUE, THEN TURN LEFT INTO CARLETONVILLE TAXI RANK, DROP OFF AND LOAD AND BACK THE SAME ROUTE
- 7.1.1.5. BEKKERSDAL MAIN TAXI RANK KHOMO-EA-HLABA (Origin), KLOOF MINE TAXI RANK (Destination) -GWRDMGWTS0536(1000141001GX00050384)FROM BEKKERSDAL MAIN RANK, LOAD, TURN LEFT INTO KHOMO-EA-HLABA STREET, PROCEED AND TURN LEFT INTO R28, TURN RIGHT INTO N12, THEN TURN LEFT INTO ROAD PASSING GLENHARVIE, THEN TURN LEFT INTO PRIVATE ROAD LEADING STRAIGHT TO KLOOF MINE TAXI RANK, DROP OFF AND LOAD AND RETURN BACK SAME ROUTE
- 7.1.1.6. BEKKERSDAL MAIN TAXI RANK KHOMO-EA-HLABA (Origin), LIBANON MINE TAXI RANK (Destination) -GPWRDMGWTS0534(1000141001GZ00050383)FROM BEKEKRSDAL MAIN RANK, LOAD, TURN LEFT INTO KHOMO-EA-HLABA STREET, PROCEED AND TURN LEFT INTO R28, TURN RIGHT INTO VANDERBIJL STREET, TURN LEFT AND PROCEED OVER RAILWAY LINE, TURN RIGHT INTO BRIDGES STREET, THEN PROCEED STRAIGHT TO LIBANON MINE TAXI RANK, DROP OFF AND LOAD RETURN USING SAME ROUTE BACK TO BEKKERSDAL
- 7.1.1.7. BEKKERSDAL MAIN TAXI RANK KHOMO-EA-HLABA (Origin), ELISBURG MINE TAXI RANK (Destination) -GPWRDMGWTS0537(1000141001GW00050386)FROM BEKKERSDAL MAIN RANK, LOAD, TURN LEFT INTO KHOMO-EA-HLABA STREET, PROCEED AND TURN LEFT INTO R28,TURN RIGHT INTO N12, PROCEED STRAIGHT UNTIL TURNING RIGHT INTO ROAD PASSING HILLSHAVEN, TURN LEFT INTO ROAD LEADING TO ELISBURG MINE TAXI RANK, DROP OFF AND LOAD AND RETURN BACK TO BEKKERSDAL PASS WESTONARIA
- 7.1.1.8. BEKKERSDAL MAIN TAXI RANK KHOMO-EA-HLABA (Origin), VENTERSPOST AND TOWNSHIP PICK UP POINT NEXT TO POST OFFICE (Destination) - GPWRDMGWTS0532(1000141001H100050387)FROM BEKKERSDAL MAIN RANK, LOAD, TURN LEFT INTO KHOMO-EA-HLABA STREET, PROCEED STRAIGHT AND PASS THE R28, TURN RIGHT INTO A ROAD LEADING TO VENTERSPOST, PROCEED AND DROP OFF AT STOP SIGN, TURN RIGHT INTO VENTERSPOST PRIVATE ROAD, PROCEED AND ENTER VENTERSPOST TOWNSHIP TEMPORARY TAXI RANK NEXT TO POST OFFICE, DROP OFF AND LOAD. RETURN BACK THE SAME ROUTE
- 7.1.1.9. BEKKERSDAL MAIN TAXI RANK KHOMO-EA-HLABA (Origin), LERATON HOSPITAL TAXI RANK (Destination) -GPWRDMGWTS0531(1000141001H910050388)FROM BEKKERSDAL MAIN RANK, LOAD, TURN LEFT INTO KHOMO-EA-HLABA STREET, TURN LEFT INTO PANYA-PANYA STREET, PROCEED TO THE NORTH WEST EXIT, TURN RIGHT INTO THE ROAD BETWEEN R28 & R558, THEN STRAIGHT AND TURN LEFT INTO R559. THEN STRAIGHT AND PASS A FOURWAY STOP, AND LEFT INTO LERATONG HOSPITAL MAIN TAXI RANK, DROP OFF AND LOAD. AND RETURN SAME ROUTE
- 7.1.1.1 BEKKERSDAL MAIN TAXI RANK KHOMO-EA-HLABA (Origin), LENASIA & BARA MAIN TAXI RANK (STATRADE ROUTE MALL) (Destination) - GPWRDMGWTS0521(1000141001H200050390)FROM BEKKERSDAL MAIN RANK, RIGHT INTO KHOMO-EA-HLABA STREET, LOAD, THEN TURN LEFT INTO R28, THEN TURN LEFT INTO N12 LEADING TO JOHANNESBURG, THEN TURN RIGHT INTO R558 LEADING TO LENASIA, THEN TURN LEFT AND 20

PROCEED OVER THE RAILWAY CROSSING, PROCEED TO MAIN RANK TRADE ROUTE MALL, DROP OFF, THEN BACK TO N12 LEADING TO JOHANNESBURG, THEN TURN LEFT INTO OLD POTCHEFSTROOM ROAD, STRAIGHT, PASS PROTEA GARDENS MALL, DROP OFF, PROCEED TO MOROKA POLICE STATION, DROP OFF ALONG THE ROAD, PROCEED TO PIMVILLE, DROP OFF, PROCEED TO BARAGWANATH TAXI RANK, DROP OFF AND LOAD AND RETURN THE SAME ROUTE.

- 7.1.1.1 BEKKERSDAL MAIN TAXI RANK KHOMO-EA-HLABA (Origin), COOKE 1, 2,3 & DOORNKOP MINE TAXI RANK (Destination) - GPWRDMGWTS0530(1000141001HA10050389)FROM BEKKERSDAL MAIN RANK, LOAD, TURN LEFT INTO KHOMO-EA-HLABA STREET, TURN LEFT INTO PANYA-PANYA STREET, THEN PROCEED TOWARDS THE NORTH-WEST, EXIT INTO THE ROAD BETWEEN R28 & R559, THEN TURN RIGHT INTO COOKE 2 MINE RANK, DROP OFF AND LOAD, PROCEED TO COOKE 3 MINE RANK, DROP OFF AND LOAD,PROCEED TO COOKE 1 MINE RANK, DROP OFF AND LOAD,RETURN BACK TO R559, PROCEED AND TURN LEFT INTO R558, PROCEED AND RETURN THE SAME ROUTE TO BEKKERSDAL
- 7.1.1.1 BEKKERSDAL MAIN TAXI RANK KHOMO-EA-HLABA (Origin), WESTONARIA MAIN TAXI RANK (EDWARD STREET) (Destination) - GPWRDMGWTS0505(1000141001GU00050392)FROM BEKKERSDAL MAIN TAXI RANK, LOAD, TURN RIGHT INTO KHOMO-EA-HLABA STREET, PROCEED AND TURN LEFT INTO R28, PROCEED AND TURN RIGHT INTO VAN DER BEIJL STREET. DROP OFF AND PICK UP, PROCEED TO GRINAKER, DROP OFF AND PICK UP, THEN TURN LEFT TO RAILWAY CROSSING, THEN TURN RIGHT INTO INDUSTRIAL AREA INTO DARFCALL STREET, PROCEED AND TURN LEFT INTO EDWARD AVENUE, PROCEED AND TURN RIGHT INTO THE WESTONARIA EDWARD STREET TAXI RANK. DROP OFF AND LOAD.

RETURN THE SAM EROUTE

ALTERNATIVELY: FROM R28, DROP OFF AT REAKAGA ROAD, PROCEED AND TURN BACK INTO EDWARD STREET, PROCEED ON EDWARD AND DROP OFF ALONG THE ROAD, PROCEED UNTIL YOU EBTER THE WESTONARION EDWARD STREET TAXI RANK

RETURN: TURN RIGHT INTO FORBES STREET, TURN LEFT INTO BOTHA STREET, TURN RIGHT INTO EDWARD STREET, AND PROCEED THROUGH THE SAME ROUTE TO BEKKERSDAL MAIN TAXI RANK.

- 7.1.1.1 BEKKERSDAL MAIN TAXI RANK KHOMO-EA-HLABA (Origin), WESTERN AREAS MINE MAIN TAXI RANK (Destination) - GPWRDMGWTS0517(1000141001GV00050391)FROM BEKKERSDAL MAIN RANK KHOMO-EA-HLABA STREET, LOAD,TURN LEFT INTO R28 PROCEED, PROCEED PAST SIMUNYE SETTLEMENT, PROCEED TO FOUR WAY STOP, DROP OFF AND LOAD THEN TURN LEFT INTO N12, THEN TURN RIGHT INTO A PRIVATE ROAD LEADING STRAIGHT TO WESTERN AREAS MINE TAXI RANK, DROP OFF AND LOAD AND RETURN THE SAME ROUTE
- 7.1.1.1 BEKKERSDAL MAIN TAXI RANK KHOMO-EA-HLABA (Origin), CARLETONVILLE MAIN TAXI RANK (Destination) -GPWRDMGWTS0529(10001410000M10050393)FROM BEKKERSDAL TAXI RANK ON KHOMO-EA-HLABA STREET, LOAD, TURN LEFT INTO R28, PROCEED PAST SIMUNYE SETTLEMENT UNTIL FOURWAY STOP (JOHANNESBURG-POTCHEFSTROOM). TURN RIGHT INTO N12 WEST, PROCEED AND TURN RIGHT INTO R501, PROCEED TO COROBRICK, DROP OFF, PROCEED TO EAST-DRIEFONTEIN ROAD, DROP OFF, PROCEED TO WEST-DRIEFONTEIN ROAD, DROP OFF, PROCEED TO FOURWAY STOP, TURN RIGHT INTO AGNEW ROAD, PROCEED OVER RAILWAY LINE INTO AGATE STREET, PROCEED PASS ANNAN ROAD, THEN TURN INTO ONXY AVENUE, AND THEN TURN LEFT INTO CARLETONVILLE TAXI RANK, DROP OFF AND LOAD AND BACK THE SAME ROUTE
- 7.1.1.1 BEKKERSDAL MAIN TAXI RANK KHOMO-EA-HLABA (Origin), JOHANNESBURG WANDERES MAIN RANK (Destination) - GPWRDMGWTS0524(1000141001H600050394)FROM BEKKERSDAL TAXI RANK, LOAD, PROCEED INTO KHOMO-EA-HLABA STREET, PROCEED PASS BEKKERSDAL WEST CLINIC UNTIL STOP SIGN, TURN RIGHT INTO R28. AT THE FOUR-WAY STOP, TURN LEFT INTO N12, PROCEED PASS ZUURBEKOM GARAGE, DROP OFF AND PICK UP, PROCEED TO LENZ N12 ROBOT, DROP OFF ALONG THE ROAD, PROCEED PASS THE SOWETO TURN-OFF, PROCEED ON N12, TURN LEFT INTO M2 EAST AND THEN TURN INTO RISSIK STREET. TURN RIGHT INTO BREE STREET AND THEN TURN LEFT INTO WANDERERS STREET, PROCEED AND ENTER WANDERES TAXI RANK. DROP OFF AND LOAD AND BACK THE SAME ROUTE.
- 7.1.1.1 BEKKERSDAL MAIN TAXI RANK KHOMO-EA-HLABA (Origin), MACHAENENG TAXI RANK (Destination) -GPWRDMGWTS0547(1000141001H800050395)FROM BEKKERSDAL TAXI RANK, LOAD, TURN LEFT INTO KHOMO-EA-HLABA STREET, PROCEED AND TURN LEFT INTO R28 TO VEREENIGING, PROCEED AND PASS THE JHB-POTCH FOUR-WAY STOP. PROCEED ON R28 AND TURN LEFT INTO GOLDEN HIGHWAY, AND TURN RIGHT INTO EVATON. COLLECT HAWKERS FROM THE FOLLOWING ADDRESS – 293 AVENDAL RD, 276 BATES ROAD, 293 WEST ROAD, 380 AVONDAL ROAD, 277 AVONDAL RD BACK THE SAME ROUTE

7.1.1.1 WESTONARIA MAIN TAXI RANK (FORGES STREET) (Origin), RANDFONTEIN STATION MAIN TAXI RANK (Destination) - GPWRDMGWTS0501(1001GT1001G110050397)FROM WESTONARIA FORBES STREET MAIN TAXI RANK, LOAD, PROCEED INTO FORBES STREET, PROCEED INTO BOTHA STREET, PROCEED TO EDWARD STREET, PROCEED INTO R28, DROP-OFF AND LOAD NEXT TO SEGAETSHO ROAD, PROCEED TO NGQONYELA STREET, DROP -OFF AND PICK UP, PROCEED TO FOUR WAYS STOP, DROP OFF, PROCEED TO RANDFONTEIN MAIN REEF ROAD AND THEN TURN LEFT INTO TWEEDE STREET, TURN RIGHT INTO VILLAGE STREET, DROP OFF, PROCEED TO SUTHERLAND STREET, TURN RIGHT INTO RANDFONTEIN STATION MAIN TAXI RANK, DROP OFF AND LOAD. RETURN THE SAME ROUTE

7.1.1.1 WESTONARIA MAIN TAXI RANK (DAVIES STREET) (Origin), LEEUDOORN MINE TAXI RANK (Destination) -GPWRDMGWTS0512(1000VO1001GY00050399)FROM WESTONARIA DAVIES STREET MAIN RANK, LOAD, TURN LEFT INTO PRESIDENT STEIN STREET, PROCEED AND TURN RIGHT INTO VAN BIEBEEK STREET, TURN RIGHT INTO JAN BLIGNAUT ROAD, PROCEED AND JOIN N12 LEADING TO POTCEFSTROOM, THEN TURN LEFT INTO A PRIVATE ROAD, DROP OFF AND LOAD, PROCEED PASS GLENHARVIE, THEN TURN RIGHT INTO A PRIVATE ROAD LEADING TO LEEUDORN MINE TAXI RANK, DROP OFF AND LOAD AND RETURN THE SAME ROUTE

- 7.1.1.1 BEKKERSDAL MAIN TAXI RANK KHOMO-EA-HLABA (Origin), RANDFONTEIN STATION MAIN TAXI RANK (Destination) - GPWRDMGWTS0525(1000141001G110050398)FROM KHOMO-EA-HLABA STREET, LOAD, TURN RIGHT INTO R28 TO RANDFONTEIN, PROCEED TO PELZVALLEY ROAD, DROP OFF AND PICK UP ALONG THE ROAD, PROCEED TO SEGAETSHO ROAD, DROP OFF AND PICK UP, PROCEED TO NGQONYELA STREET, DROP OFF AND PICK UP, PROCEED TO FOUR WAY STOP, DROP OFF, PROCEED TO RANDFONTEIN MAIN REEF ROAD, TURN LEFT INTO TWEEDE STREET, AND TURN RIGHT INTO VILLAGE STREET, DROP OFF, PROCEED TO SUTHERLAND STREET, TURN LEFT AND ENTER RANDFONTEIN STATION MAIN TAXI RANK, DROP OFF AND LOAD AND RETURN SAME ROUTE.
- 7.1.1.2 WESTONARIA MAIN TAXI RANK (DAVIES STREET) (Origin), ELISBURG MINE TAXI RANK (Destination) -GPWRDMGWTS0509(1000VO1001GW00050402)FROM WESTONARIA DAVIES STREET RANK, LOAD, PROCEED INTO PRESIDENT STREET, PROCEED INTO VAN RIEBEECK STREET, PROCEED INTO NEPTUNUS STREET, THEN TURN RIGHT INTO R28, PROCEED PASS FOUR WAY STOP, DROP OFF AND PICK UP ALONG R28, PROCEED INTO R28 ROAD LEADING TO VEREENIGING, THEN TURN RIGHT INTO A PRIVATE ROAD PASSING HILLSHAVEN, DROP OFF AND PICK UP, THEN PROCEED INTO D1520 ROAD, TURN LEFT INTO A PRIVATE ROAD LEADING TO ELISBURG MINE TAXI RANK. DROP OFF AND LOAD AND RETURN THE SAME ROUTE.
- 7.1.1.2 BEKKERSDAL MAIN TAXI RANK KHOMO-EA-HLABA (Origin), WESTERN AREAS MINE MAIN TAXI RANK (Destination) - GPWRDMGWTS0538(1000VO1001GV00050401)FROM BEKKERSDAL MAIN TAXI RANK, LOAD, TURN LEFT INTO KHOMO-EA-HLABA STREET, TURN LEFT INTO R28, PROCEED PAST SIMUNYE SETTLEMENT, TURN LEFT INTO N12, THEN TURN RIGHT INTO PRIVATE ROAD LEADING TO WESTERN AREAS MINE TAXI RANK, DROP OFF AND LOAD. AND RETURN THE SAME ROUTE
- 7.1.1.2 WESTONARIA MAIN TAXI RANK (DAVIES STREET) (Origin), POORTJIE MAIN TAXI RANK (Destination) -GPWRDMGWTS0515(1000VO1001H000050400)FROM WESTONARIA DAVIES STREET RANK, LOAD, PROCEED INTO PRESIDENT STREET, PROCEED INTO NEPTUNUS STREET, THEN TURN RIGHT INTO R28, PROCEED PASS FOUR WAY STOP, ALONG R28 DROP OFF, PROCEED TO ENGEN GARAGE DROP OFF AND PICK UP, PROCEED TO JACHFONTEIN, DROP OFF AND PICK UP, PROCEED AND TURN LEFT INTO A ROAD LEADING TO POORTJIE MAIN RANK, DROP OFF AND LOAD AND RETURN THE SAME ROUTE
- 7.1.1.2 WESTONARIA MAIN TAXI RANK (DAVIES STREET) (Origin), LENASIA & BARA STATION MAIN TAXI RANK (TRADE ROUTE MALL) (Destination) - GPWRDMGWTS0522(1000VO1001H300050403)FROM WESTONARIA DAVIES STREET RANK, LOAD, PROCEED INTO PRESIDENT STREET, PROCEED INTO VAN RIEBEECK STREET, PROCEED INTO NEPUTUNUS STREET, TURN RIGHT INTO R28, THEN LEFT INTO N12, PROCEED TO ZUURBEKOM GARAGE, DROP OFF AND LOAD, PROCEED INTO R558, LEADING TO LENASIA, PROCEED OVER THE RAILWAY CROSSING, PROCEED TO TRADE ROUTE MALL MAIN RANK, DROP OFF BACK, RETURN BACK TO N12 LEADING TO JOHANNESBURG, THEN TURN LEFT INTO OLD POTCHEFSTROOM ROAD, PROCEED TO PROTEA GARDEN MALL, DROP OFF, PROCEED TO MOROKA POLICE STATION, DROP OFF ALONG THE ROAD, PROCEED TO PIMVILLE, DROP OFF ALONG THE ROAD, PROCEED TO BARAGWANATH TAXI RANK, DROP OFF AND LOAD. AND RETURN THE SAME ROUTE
- 7.1.1.2 WESTONARIA MAIN TAXI RANK (DAVIES STREET) (Origin), KLOOF MINE TAXI RANK (Destination) -
- GPWRDMGWTS0510(1000VO1001GX00050404)FROM WESTONARIA DAVIES STREET TAXI RANK, LOAD, TURN LEFT INTO PRESIDENT STYN STREET, TURN RIGHT INTO VAN RIEBEECK STREET, TURN RIGHT INTO JAN BLIGNAUT STREET, THEN TURN RIGHT INTO N12 LEADING TO POTCHEFSTROOM, THEN TURN LEFT INTO A 22

PRIVATE ROAD, DROP OFF AND PICK UP, TURN LEFT INTO BURNSKLOOF DRIVE, DROP OFF NEXT TO TOTAL GARAGE, PROCEED AND TURN LEFT INTO WATERKLOOF STREET, PROCEED PASS FOURWAY STOP, TURN RIGHT INTO BLOMSKLOOF DRIVE, PROCEED AND DROP OFF AND PICK UP AT SPAR, PROCEED AND TURN RIGHT INTO DE VILLIERSKLOOF STREET, DROP OFF, PROCEED AND TURN LEFT INTO PROTEA AVENUE, DROP OFF, TURN BACK AT PINE STREET AND RETURN ALONG PROTEA AVENUE, TURN LEFT INTO GLENHARVIE ROAD, PROCEED PASS KLOOF MINE MAIN OFFICES, PROCEED AND TURN LEFT NEXT TO THE KLOOF OLD POST OFFICES, PROCEED AND TURN RIGHT INTO THE MINE MAIN GATE, PROCEED INTO THE MINE TAXI RANK, DROP OFF AND LOAD.RETURN THE SAME ROUTE

- 7.1.1.2 WESTONARIA MAIN TAXI RANK (EDWARD STREET) (Origin), COOKE 3 MINE TAXI RANK (Destination) -GPWRDMGWTS0527(1001GU1001HB10050405)FROM WESTONARIA EDWARD STREET MAIN TAXI RANK, LOAD, TURN RIGHT FORBES STREET, PROCEED AND TURN LEFT INTO VAN REEBIEK STREET, TURN LEFT INTO NEPTUNUS STREET, TURN RIGHT INTO R28, TURN LEFT INTO N12, PROCEED PASS SIMUNYE EXT 4, TURN LEFT INTO COOK SECTION PRIVATE RD, PROCEED ACROSS RAILWAY LINE, PROCEED AND ENTER COOK 3 MINE TAXI RANK, DROP OFF AND LOAD. RETURN THE SAME ROUTE
- 7.1.1.2 WESTONARIA MAIN TAXI RANK (DAVIES STREET) (Origin), RANDFONTEIN STATION MAIN TAXI RANK (Destination) - GPWRDMGWTS0526(1001GT1001G110050407)FROM FORBES STREET TAXI RANK, LOAD, PROCEED INTO FORBES STREET, PROCEED INTO BOTHA STREET, PROCEED UP TO EDWARDS STREET, TURN RIGHT INTO R28, PROCEED TO PEZVALLEY ROAD, DROP OFF, PROCEED TO SEGAETSHO ROAD DROP OFF, PROCEED TO NGQONYELA STREET, DROP OFF, PROCEED TO FOUR-WAY STOP, DROP OFF, PROCEED TO MAIN REEF ROAD IN RANDFONTEIN, TURN LEFT INTO TWEEDE STREET, TURN RIGHT INTO VILLAGE STREET, DROP OFF, PROCEED TO SUTHERLAND STREET, TURN LEFT INTO RANDFONTEIN STATION TAXI RANK, DROP OFF AND LOAD AND RETURN THE SAME ROUTE.
- 7.1.1.2 WESTONARIA MAIN TAXI RANK (DAVIES STREET) (Origin), VENTERSPOST AND TOWNSHIP PICK UP POINT NEXT TO POST OFFICE (Destination) - GPWRDMGWTS0520(1001GU1001H100050406)FROM WESTONARIA FORBES RANK, LOAD, TURN LEFT INTO FORBES STREET, THEN LEFT INTO CONDRINGTON STREET, THEN RIGHT OVER THE RAILWAY CROSSING, PROCEED AND TURN LEFT INTO VANDERBIJL STREET, PROCEED STRAIGHT TO VENTERPOST MINE, DROP OFF AND LOAD, THEN PROCEED TO VENTERPOST TOWNSHIP, DROP OFF AND LOAD. AND RETURN THE SAME ROUTE.
- 7.1.1.2 WESTONARIA MAIN TAXI RANK (DAVIES STREET) (Origin), LIBANON MINE TAXI RANK (Destination) -GPWRDMGWTS0514(1000VO1001GZ00051614)FROM WESTONARIA DAVIES STREET TAXI RANK, LOAD, TURN LEFT INTO PRESIDENT STYN STREET, TURN RIGHT INTO BOTHA STREET WHICH JOINS BRIDGES STREET, THEN PROCEED STRAIGHT TO LIBANON MINE TAXI RANK. DROP OFF AND LOAD. AND RETURN THE SAME ROUTE
- 7.1.1.2 BEKKERSDAL MAIN TAXI RANK KHOMO-EA-HLABA (Origin), LEEUDOORN MINE TAXI RANK (Destination) -GPWRDMGWTS0511(1001H51001GY00051613)FROM BEKKERSDAL MAIN TAXI RANK, LOAD, TURN RIGHT INTO KHOMO-EA-HLABA STREET, PROCEED TO R28 ROAD, TURN LEFT INTO R28, THEN TURN RIGHT INTO N12, LEADING TO POTCHEFSTROOM, THEN TURN LEFT INTO A PRIVATE ROAD, DROP OFF AND LOAD, PROCEED PASS GLENHARVIE, THEN TURN RIGHT INTO A PRIVATE ROAD LEADING TO LEEUDORN MINE TAXI RANK DROP OFF AND LOAD AND RETURN THE SAME ROUTE.
- 7.1.1.3 WESTONARIA MAIN TAXI RANK (DAVIES STREET) (Origin), CARLETONVILLE MAIN TAXI RANK (Destination) -GPWRDMGWTS0528(1000VO10000M10051617)FROM DAVIES STREET TAXI RANK, LOAD, PROCEED INTO ALLEN STREET, TURN RIGHT INTO BOTHA STREET, TURN LEFT INTO LIBANON GOLD MINE PRIVATE ROAD, THEN TURN RIGHT INTO N12 (JOHANNESBURG-POTCHEFSTROOM ROAD), THEN TURN RIGHT INTO R501, PROCEED PASS COROBRICK, DROP OFF, PROCEED TO EAST-DRIEFONTEIN ROAD, DROP OFF, PROCEED TO WEST-DRIEFONTEIN ROAD, DROP OFF, PROCEED TO FOUR WAY STOP, TURN INTO AGNEW STREET, PROCEED OVER RAILWAY LINE INTO AGATE STREET,PROCEED PASS ANNAN ROAD, THEN TURN INTO ONYX AVENUE, THEN TURN LEFT INTO CARLETONVILLE TAXI RANK, DROP OFF AND LOAD. AND BACK SAME ROUTE.
- 7.1.1.3 BEKKERSDAL MAIN TAXI RANK KHOMO-EA-HLABA (Origin), KLOOF MINE TAXI RANK (Destination) -GPWRDMGWTS0519(1001H51001GX00050378)FROM BEKKERSDAL MAIN RANK INTO KHOMO-EA-HLABA STREET, LOAD, TURN LEFT INTO R28, PROCEED PAST SIMUNYE SETTLEMENT INTO FOURWAY STOP, THEN TURN RIGHT INTO N12, PROCEED TILL PROTEA, DROP OFF AND LOAD ALONG THE ROAD, PROCEED TILL LIBANON PRIVATE ROAD, DROP OFF AND PICK UP ALONG THE ROAD, PROCEED AND TURN LEFT INTO GLENHARVIE PRIVATE ROAD, PROCEED AND TURN LEFT INTO BARNSKLOOF DRIVE, DROP OFF AND PICK UP NEXT TO TOTAL GARAGE, PROCEED AND DROP OFF ALONG THE ROAD TILL STOP SIGN, THEN TURN LEFT INTO WATERSKLOOF STREET, PROCEED PASSING FOUR-WAY STOP, TURN RIGHT INTO BLOMSKLOOF STREET, DROP OFF AND PICK UP AT SPAR, PROCEED AND TURN RIGHT INTO DEVILLIERS KLOOF STREET, 23

DROP OFF AND PICK UP TILL T-JUNCTION, TURN LEFT INTO PROTEA STREET, PROCEED AND DROP OFF/PICK UP TILL PINE STREET AND RETURN THE SAME ROUTE, TURN LEFT INTO GLENHARVIE/KLOOF PRIVATE ROAD, PROCEED PASS KLOOF MINE OFFICES, DROP OFF AND PICK UP ALONG THE ROAD, PROCEED TO THREE WAY STOP AND TURN LEFT INTO KLOOF MINE TAXI RANK, DROP OFF AND LOAD AND BACK THE SAME ROUTE.

- 7.1.1.3 BEKKERSDAL MAIN TAXI RANK KHOMO-EA-HLABA (Origin), POORTJIE MAIN TAXI RANK (Destination) -GWRDMGWTS0539(1001H51001H000050377)FROM BEKKERSDAL KHOMO-EA-HLABA TAXI RANK, LOAD, TURN LEFT INTO KHOMO-EA-HLABA STREET, PROCEED AND TURN LEFT INTO R28, PROCEED PASS FOURWAY STOP (JHB-POTCH), PROCEED ON R28 AND ENTER POORTJIE MAIN TAXI RANK, DROP OFF AND LOAD AND BACK USING SAME ROUTE TO BEKKERSDAL VIA WESTONARIA
- 7.1.1.3 BEKKERSDAL MAIN TAXI RANK KHOMO-EA-HLABA (Origin), ELISBURG MINE TAXI RANK (Destination) -GPWRDMGWTS0518(1000141001GW00050379)FROM BĚKKERSDAL MAIN RANK INTO KHÒMO-EA-HLABA STREET, LOAD; PROCEED TO R28 ROAD, TURN LEFT INTO R28, THEN PROCEED STRAIGHT AND CROSS THE FOUR WAY STOP, DROP OFF AND PICK UP, THEN TURN RIGHT INTO A ROAD WHICH PASSES HILLSHAVEN, THEN TURN LEFT INTO A ROAD LEADING TOWARD THE MINE AND TURN LEFT INTO A PRIVATE MINE ROAD LEADING TO ELISBURG MINE RANK AND RETURN THE SAME ROUTE
- 7.1.1.3 BEKKERSDAL MAIN TAXI RANK KHOMO-EA-HLABA (Origin), LIBANON MINE TAXI RANK (Destination) -GPWRDMGWTS0513(1001H51001GZ00050376)FROM BEKEKRSDAL MAIN RANK, LOAD, TURN LEFT INTO KHOMO-EA-HLABA STREET, PROCEED TO R28 ROAD, TURN LEFT INTO R28, TURN RIGHT INTO VANDERBIJL STREET, TURN LEFT AND PROCEED OVER THE RAIL-WAY CROSSING THEN TURN RIGHT AND LEFT THEN PROCEED STRAIGHT AND TURN RIGHT INTO BRIDGES STREET, PROCEED STRAIGHT TO LIBANON MINE TAXI RANK, DROP OFF AND LOAD

RETURN USING SAME ROUTE BACK TO BEKKERSDAL

1) AOGPGP0110033 2) N GCALANGOBUTHI 6706105979088 3) 3 BEGONIA STREET, WESTONARIA, WESTONARIA, **1780 GREATER WESTONARIA TRANSPORT** 3 SERVICES

5) 1 x 14 (Seating)

Gazette Number: WR30 (18 Apr 2012)

4) not available New OL

6)

7.1.) Proposed List of Routes

- 7.1.1.) Minibus taxi-type service
- 7.1.1.1. BEKKERSDAL MAIN TAXI RANK KHOMO-EA-HLABA (Origin), KLOOF MINE TAXI RANK (Destination) -GPWRDMGWTS0519(1001H51001GX00050378)FROM BEKKERSDAL MAIN RANK INTO KHOMO-EA-HLABA STREET, LOAD, TURN LEFT INTO R28, PROCEED PAST SIMUNYE SETTLEMENT INTO FOURWAY STOP, THEN TURN RIGHT INTO N12, PROCEED TILL PROTEA, DROP OFF AND LOAD ALONG THE ROAD, PROCEED TILL LIBANON PRIVATE ROAD, DROP OFF AND PICK UP ALONG THE ROAD, PROCEED AND TURN LEFT INTO GLENHARVIE PRIVATE ROAD, PROCEED AND TURN LEFT INTO BARNSKLOOF DRIVE, DROP OFF AND PICK UP NEXT TO TOTAL GARAGE. PROCEED AND DROP OFF ALONG THE ROAD TILL STOP SIGN. THEN TURN LEFT INTO WATERSKLOOF STREET, PROCEED PASSING FOUR-WAY STOP, TURN RIGHT INTO BLOMSKLOOF STREET, DROP OFF AND PICK UP AT SPAR, PROCEED AND TURN RIGHT INTO DEVILLIERS KLOOF STREET, DROP OFF AND PICK UP TILL T-JUNCTION, TURN LEFT INTO PROTEA STREET, PROCEED AND DROP OFF/PICK. UP TILL PINE STREET AND RETURN THE SAME ROUTE, TURN LEFT INTO GLENHARVIE/KLOOF PRIVATE ROAD, PROCEED PASS KLOOF MINE OFFICES, DROP OFF AND PICK UP ALONG THE ROAD, PROCEED TO THREE WAY STOP AND TURN LEFT INTO KLOOF MINE TAXI RANK, DROP OFF AND LOAD AND BACK THE SAME ROUTE.
- 7.1.1.2. BEKKERSDAL MAIN TAXI RANK KHOMO-EA-HLABA (Origin), ELISBURG MINE TAXI RANK (Destination) -GPWRDMGWTS0518(1000141001GW00050379)FROM BEKKERSDAL MAIN RANK INTO KHOMO-EA-HLABA STREET, LOAD; PROCEED TO R28 ROAD, TURN LEFT INTO R28, THEN PROCEED STRAIGHT AND CROSS THE FOUR WAY STOP, DROP OFF AND PICK UP, THEN TURN RIGHT INTO A ROAD WHICH PASSES HILLSHAVEN. THEN TURN LEFT INTO A ROAD LEADING TOWARD THE MINE AND TURN LEFT INTO A PRIVATE MINE ROAD LEADING TO ELISBURG MINE RANK AND RETURN THE SAME ROUTE
- 7.1.1.3. BEKKERSDAL MAIN TAXI RANK KHOMO-EA-HLABA (Origin), LIBANON MINE TAXI RANK (Destination) GPWRDMGWTS0513(1001H51001GZ00050376)FROM BEKEKRSDAL MAIN RANK, LOAD, TURN LEFT INTO

KHOMO-EA-HLABA STREET, PROCEED TO R28 ROAD, TURN LEFT INTO R28, TURN RIGHT INTO VANDERBIJL STREET, TURN LEFT AND PROCEED OVER THE RAIL-WAY CROSSING, THEN TURN RIGHT AND LEFT THEN PROCEED STRAIGHT AND TURN RIGHT INTO BRIDGES STREET, PROCEED STRAIGHT TO LIBANON MINE TAXI RANK, DROP OFF AND LOAD RETURN USING SAME ROUTE BACK TO BEKKERSDAL

- 7.1.1.4. WESTONARIA MAIN TAXI RANK (DAVIES STREET) (Origin), LIBANON MINE TAXI RANK (Destination) -GPWRDMGWTS0514(1000VO1001GZ00051614)FROM WESTONARIA DAVIES STREET TAXI RANK, LOAD, TURN LEFT INTO PRESIDENT STYN STREET, TURN RIGHT INTO BOTHA STREET WHICH JOINS BRIDGES STREET, THEN PROCEED STRAIGHT TO LIBANON MINE TAXI RANK. DROP OFF AND LOAD. AND RETURN THE SAME ROUTE
- 7.1.1.5. WESTONARIA MAIN TAXI RANK (DAVIES STREET) (Origin), CARLETONVILLE MAIN TAXI RANK (Destination) -GPWRDMGWTS0528(1000VO10000M10051617)FROM DAVIES STREET TAXI RANK, LOAD, PROCEED INTO ALLEN STREET, TURN RIGHT INTO BOTHA STREET, TURN LEFT INTO LIBANON GOLD MINE PRIVATE ROAD, THEN TURN RIGHT INTO N12 (JOHANNESBURG-POTCHEFSTROOM ROAD), THEN TURN RIGHT INTO R501, PROCEED PASS COROBRICK, DROP OFF, PROCEED TO EAST-DRIEFONTEIN ROAD, DROP OFF, PROCEED TO WEST-DRIEFONTEIN ROAD, DROP OFF, PROCEED TO FOUR WAY STOP, TURN INTO AGNEW STREET, PROCEED OVER RAILWAY LINE INTO AGATE STREET,PROCEED PASS ANNAN ROAD, THEN TURN INTO ONYX AVENUE, THEN TURN LEFT INTO CARLETONVILLE TAXI RANK, DROP OFF AND LOAD. AND BACK SAME ROUTE.
- 7.1.1.6. WESTONARIA MAIN TAXI RANK (DAVIES STREET) (Origin), RANDFONTEIN STATION MAIN TAXI RANK (Destination) - GPWRDMGWTS0526(1001GT1001G110050407)FROM FORBES STREET TAXI RANK, LOAD, PROCEED INTO FORBES STREET, PROCEED INTO BOTHA STREET, PROCEED UP TO EDWARDS STREET, TURN RIGHT INTO R28, PROCEED TO PEZVALLEY ROAD, DROP OFF, PROCEED TO SEGAETSHO ROAD DROP OFF, PROCEED TO NGQONYELA STREET, DROP OFF, PROCEED TO FOUR-WAY STOP, DROP OFF, PROCEED TO MAIN REEF ROAD IN RANDFONTEIN, TURN LEFT INTO TWEEDE STREET, TURN RIGHT INTO VILLAGE STREET, DROP OFF, PROCEED TO SUTHERLAND STREET, TURN LEFT INTO RANDFONTEIN STATION TAXI RANK, DROP OFF AND LOAD AND RETURN THE SAME ROUTE.
- 7.1.1.7. BEKKERSDAL MAIN TAXI RANK KHOMO-EA-HLABA (Origin), LEEUDOORN MINE TAXI RANK (Destination) -GPWRDMGWTS0511(1001H51001GY00051613)FROM BEKKERSDAL MAIN TAXI RANK, LOAD, TURN RIGHT INTO KHOMO-EA-HLABA STREET, PROCEED TO R28 ROAD, TURN LEFT INTO R28, THEN TURN RIGHT INTO N12, LEADING TO POTCHEFSTROOM, THEN TURN LEFT INTO A PRIVATE ROAD, DROP OFF AND LOAD, PROCEED PASS GLENHARVIE, THEN TURN RIGHT INTO A PRIVATE ROAD LEADING TO LEEUDORN MINE TAXI RANK DROP OFF AND LOAD AND RETURN THE SAME ROUTE.
- 7.1.1.8. WESTONARIA MAIN TAXI RANK (EDWARD STREET) (Origin), COOKE 3 MINE TAXI RANK (Destination) -GPWRDMGWTS0527(1001GU1001HB10050405)FROM WESTONARIA EDWARD STREET MAIN TAXI RANK, LOAD, TURN RIGHT FORBES STREET, PROCEED AND TURN LEFT INTO VAN REEBIEK STREET, TURN LEFT INTO NEPTUNUS STREET, TURN RIGHT INTO R28, TURN LEFT INTO N12, PROCEED PASS SIMUNYE EXT 4, TURN LEFT INTO COOK SECTION PRIVATE RD, PROCEED ACROSS RAILWAY LINE, PROCEED AND ENTER COOK 3 MINE TAXI RANK, DROP OFF AND LOAD. RETURN THE SAME ROUTE
- 7.1.1.9. WESTONARIA MAIN TAXI RANK (DAVIES STREET) (Origin), VENTERSPOST AND TOWNSHIP PICK UP POINT NEXT TO POST OFFICE (Destination) - GPWRDMGWTS0520(1001GU1001H100050406)FROM WESTONARIA FORBES RANK, LOAD, TURN LEFT INTO FORBES STREET, THEN LEFT INTO CONDRINGTON STREET, THEN RIGHT OVER THE RAILWAY CROSSING, PROCEED AND TURN LEFT INTO VANDERBIJL STREET, PROCEED STRAIGHT TO VENTERPOST MINE, DROP OFF AND LOAD, THEN PROCEED TO VENTERPOST TOWNSHIP, DROP OFF AND LOAD. AND RETURN THE SAME ROUTE.
- 7.1.1.1 WESTONARIA MAIN TAXI RANK (DAVIES STREET) (Origin), LENASIA & BARA STATION MAIN TAXI RANK (TRADE ROUTE MALL) (Destination) - GPWRDMGWTS0522(1000VO1001H300050403)FROM WESTONARIA DAVIES STREET RANK, LOAD, PROCEED INTO PRESIDENT STREET, PROCEED INTO VAN RIEBEECK STREET, PROCEED INTO NEPUTUNUS STREET, TURN RIGHT INTO R28, THEN LEFT INTO N12, PROCEED TO ZUURBEKOM GARAGE, DROP OFF AND LOAD, PROCEED INTO R558, LEADING TO LENASIA, PROCEED OVER THE RAILWAY CROSSING, PROCEED TO TRADE ROUTE MALL MAIN RANK, DROP OFF BACK, RETURN BACK TO N12 LEADING TO JOHANNESBURG, THEN TURN LEFT INTO OLD POTCHEFSTROOM ROAD, PROCEED TO PROTEA GARDEN MALL, DROP OFF, PROCEED TO MOROKA POLICE STATION, DROP OFF ALONG THE ROAD, PROCEED TO PIMVILLE, DROP OFF ALONG THE ROAD, PROCEED TO BARAGWANATH TAXI RANK, DROP OFF AND LOAD.

AND RETURN THE SAME ROUTE

- 7.1.1.1 WESTONARIA MAIN TAXI RANK (DAVIES STREET) (Origin), KLOOF MINE TAXI RANK (Destination) -GPWRDMGWTS0510(1000VO1001GX00050404)FROM WESTONARIA DAVIES STREET TAXI RANK, LOAD, TURN LEFT INTO PRESIDENT STYN STREET, TURN RIGHT INTO VAN RIEBEECK STREET, TURN RIGHT INTO JAN BLIGNAUT STREET, THEN TURN RIGHT INTO N12 LEADING TO POTCHEFSTROOM, THEN TURN LEFT INTO A PRIVATE ROAD, DROP OFF AND PICK UP, TURN LEFT INTO BURNSKLOOF DRIVE, DROP OFF NEXT TO TOTAL GARAGE, PROCEED AND TURN LEFT INTO WATERKLOOF STREET, PROCEED PASS FOURWAY STOP, TURN RIGHT INTO BLOMSKLOOF DRIVE, PROCEED AND DROP OFF, AND PICK UP AT SPAR, PROCEED AND TURN RIGHT INTO DE VILLIERSKLOOF STREET, DROP OFF, PROCEED AND TURN LEFT INTO PROTEA AVENUE, DROP OFF, TURN BACK AT PINE STREET AND RETURN ALONG PROTEA AVENUE, TURN LEFT INTO GLENHARVIE ROAD, PROCEED PASS KLOOF MINE MAIN OFFICES, PROCEED AND TURN LEFT NEXT TO THE KLOOF OLD POST OFFICES, PROCEED AND TURN RIGHT INTO THE MINE MAIN GATE, PROCEED INTO THE MINE TAXI RANK, DROP OFF AND LOAD.RETURN THE SAME ROUTE
- 7.1.1.1 WESTONARIA MAIN TAXI RANK (DAVIES STREET) (Origin), LEEUDOORN MINE TAXI RANK (Destination) -GPWRDMGWTS0512(1000VO1001GY00050399)FROM WESTONARIA DAVIES STREET MAIN RANK, LOAD, TURN LEFT INTO PRESIDENT STEIN STREET, PROCEED AND TURN RIGHT INTO VAN BIEBEEK STREET, TURN RIGHT INTO JAN BLIGNAUT ROAD, PROCEED AND JOIN N12 LEADING TO POTCEFSTROOM, THEN TURN LEFT INTO A PRIVATE ROAD, DROP OFF AND LOAD, PROCEED PASS GLENHARVIE, THEN TURN RIGHT INTO A PRIVATE ROAD LEADING TO LEEUDORN MINE TAXI RANK, DROP OFF AND LOAD AND RETURN THE SAME ROUTE
- 7.1.1.1 WESTONARIA MAIN TAXI RANK (DAVIES STREET) (Origin), POORTJIE MAIN TAXI RANK (Destination) -GPWRDMGWTS0515(1000VO1001H000050400)FROM WESTONARIA DAVIES STREET RANK, LOAD, PROCEED INTO PRESIDENT STREET, PROCEED INTO NEPTUNUS STREET, THEN TURN RIGHT INTO R28, PROCEED PASS FOUR WAY STOP, ALONG R28 DROP OFF, PROCEED TO ENGEN GARAGE DROP OFF AND PICK UP, PROCEED TO JACHFONTEIN, DROP OFF AND PICK UP, PROCEED AND TURN LEFT INTO A ROAD LEADING TO POORTJIE MAIN RANK, DROP OFF AND LOAD AND RETURN THE SAME ROUTE
- 7.1.1.1 BEKKERSDAL MAIN TAXI RANK KHOMO-EA-HLABA (Origin), WESTERN AREAS MINE MAIN TAXI RANK (Destination) - GPWRDMGWTS0538(1000VO1001GV00050401)FROM BEKKERSDAL MAIN TAXI RANK, LOAD, TURN LEFT INTO KHOMO-EA-HLABA STREET, TURN LEFT INTO R28, PROCEED PAST SIMUNYE SETTLEMENT, TURN LEFT INTO N12, THEN TURN RIGHT INTO PRIVATE ROAD LEADING TO WESTERN AREAS MINE TAXI RANK, DROP OFF AND LOAD. AND RETURN THE SAME ROUTE
- 7.1.1.1 WESTONARIA MAIN TAXI RANK (DAVIES STREET) (Origin), ELISBURG MINE TAXI RANK (Destination) -GPWRDMGWTS0509(1000VO1001GW00050402)FROM WESTONARIA DAVIES STREET RANK, LOAD, PROCEED INTO PRESIDENT STREET, PROCEED INTO VAN RIEBEECK STREET, PROCEED INTO NEPTUNUS STREET, THEN TURN RIGHT INTO R28, PROCEED PASS FOUR WAY STOP, DROP OFF AND PICK UP ALONG R28, PROCEED INTO R28 ROAD LEADING TO VEREENIGING, THEN TURN RIGHT INTO A PRIVATE ROAD PASSING HILLSHAVEN, DROP OFF AND PICK UP, THEN PROCEED INTO D1520 ROAD, TURN LEFT INTO A PRIVATE ROAD LEADING TO ELISBURG MINE TAXI RANK. DROP OFF AND LOAD AND RETURN THE SAME ROUTE.
- 7.1.1.1 WESTONARIA MAIN TAXI RANK (FORGES STREET) (Origin), RANDFONTEIN STATION MAIN TAXI RANK (Destination) - GPWRDMGWTS0501(1001GT1001G110050397)FROM WESTONARIA FORBES STREET MAIN TAXI RANK, LOAD, PROCEED INTO FORBES STREET, PROCEED INTO BOTHA STREET, PROCEED TO EDWARD STREET, PROCEED INTO R28, DROP-OFF AND LOAD NEXT TO SEGAETSHO ROAD, PROCEED TO NGQONYELA STREET, DROP -OFF AND PICK UP, PROCEED TO FOUR WAYS STOP, DROP OFF, PROCEED TO RANDFONTEIN MAIN REEF ROAD AND THEN TURN LEFT INTO TWEEDE STREET, TURN RIGHT INTO VILLAGE STREET, DROP OFF, PROCEED TO SUTHERLAND STREET, TURN RIGHT INTO RANDFONTEIN STATION MAIN TAXI RANK, DROP OFF AND LOAD. RETURN THE SAME ROUTE
- 7.1.1.1 BEKKERSDAL MAIN TAXI RANK KHOMO-EA-HLABA (Origin), RANDFONTEIN STATION MAIN TAXI RANK (Destination) - GPWRDMGWTS0525(1000141001G110050398)FROM KHOMO-EA-HLABA STREET, LOAD, TURN RIGHT INTO R28 TO RANDFONTEIN, PROCEED TO PELZVALLEY ROAD, DROP OFF AND PICK UP ALONG THE ROAD, PROCEED TO SEGAETSHO ROAD, DROP OFF AND PICK UP, PROCEED TO NGQONYELA STREET, DROP OFF AND PICK UP, PROCEED TO FOUR WAY STOP, DROP OFF, PROCEED TO RANDFONTEIN MAIN REEF ROAD, TURN LEFT INTO TWEEDE STREET, AND TURN RIGHT INTO VILLAGE STREET, DROP OFF, PROCEED TO SUTHERLAND STREET, TURN LEFT AND ENTER RANDFONTEIN STATION MAIN TAXI RANK, DROP OFF AND LOAD AND RETURN SAME ROUTE.
- 7.1.1.1 BEKKERSDAL MAIN TAXI RANK KHOMO-EA-HLABA (Origin), JOHANNESBURG WANDERES MAIN RANK (Destination) - GPWRDMGWTS0524(1000141001H600050394)FROM BEKKERSDAL TAXI RANK, LOAD, PROCEED

INTO KHOMO-EA-HLABA STREET, PROCEED PASS BEKKERSDAL WEST CLINIC UNTIL STOP SIGN, TURN RIGHT INTO R28. AT THE FOUR-WAY STOP, TURN LEFT INTO N12, PROCEED PASS ZUURBEKOM GARAGE, DROP OFF AND PICK UP, PROCEED TO LENZ N12 ROBOT, DROP OFF ALONG THE ROAD, PROCEED PASS THE SOWETO TURN-OFF, PROCEED ON N12, TURN LEFT INTO M2 EAST AND THEN TURN INTO RISSIK STREET. TURN RIGHT INTO BREE STREET AND THEN TURN LEFT INTO WANDERERS STREET, PROCEED AND ENTER WANDERES TAXI RANK. DROP OFF AND LOAD AND BACK THE SAME ROUTE.

- 7.1.1.1 BEKKERSDAL MAIN TAXI RANK KHOMO-EA-HLABA (Origin), MACHAENENG TAXI RANK (Destination) -GPWRDMGWTS0547(1000141001H800050395)FROM BEKKERSDAL TAXI RANK, LOAD, TURN LEFT INTO KHOMO-EA-HLABA STREET, PROCEED AND TURN LEFT INTO R28 TO VEREENIGING, PROCEED AND PASS THE JHB-POTCH FOUR-WAY STOP. PROCEED ON R28 AND TURN LEFT INTO GOLDEN HIGHWAY, AND TURN RIGHT INTO EVATON. COLLECT HAWKERS FROM THE FOLLOWING ADDRESS – 293 AVENDAL RD, 276 BATES ROAD, 293 WEST ROAD, 380 AVONDAL ROAD, 277 AVONDAL RD BACK THE SAME ROUTE
- 7.1.1.2 BEKKERSDAL MAIN TAXI RANK KHOMO-EA-HLABA (Origin), WESTONARIA MAIN TAXI RANK (EDWARD STREET) (Destination) - GPWRDMGWTS0505(1000141001GU00050392)FROM BEKKERSDAL MAIN TAXI RANK, LOAD, TURN RIGHT INTO KHOMO-EA-HLABA STREET, PROCEED AND TURN LEFT INTO R28, PROCEED AND TURN RIGHT INTO VAN DER BEIJL STREET. DROP OFF AND PICK UP, PROCEED TO GRINAKER, DROP OFF AND PICK UP, THEN TURN LEFT TO RAILWAY CROSSING, THEN TURN RIGHT INTO INDUSTRIAL AREA INTO DARFCALL STREET, PROCEED AND TURN LEFT INTO EDWARD AVENUE, PROCEED AND TURN RIGHT INTO THE WESTONARIA EDWARD STREET TAXI RANK. DROP OFF AND LOAD.

RETURN THE SAM EROUTE

ALTERNATIVELY: FROM R28, DROP OFF AT REAKAGA ROAD, PROCEED AND TURN BACK INTO EDWARD STREET, PROCEED ON EDWARD AND DROP OFF ALONG THE ROAD, PROCEED UNTIL YOU EBTER THE WESTONARION EDWARD STREET TAXI RANK

RETURN: TURN RIGHT INTO FORBES STREET, TURN LEFT INTO BOTHA STREET, TURN RIGHT INTO EDWARD STREET, AND PROCEED THROUGH THE SAME ROUTE TO BEKKERSDAL MAIN TAXI RANK.

- 7.1.1.2 BEKKERSDAL MAIN TAXI RANK KHOMO-EA-HLABA (Origin), CARLETONVILLE MAIN TAXI RANK (Destination) -GPWRDMGWTS0529(10001410000M10050393)FROM BEKKERSDAL TAXI RANK ON KHOMO-EA-HLABA STREET, LOAD, TURN LEFT INTO R28, PROCEED PAST SIMUNYE SETTLEMENT UNTIL FOURWAY STOP (JOHANNESBURG-POTCHEFSTROOM). TURN RIGHT INTO N12 WEST, PROCEED AND TURN RIGHT INTO R501, PROCEED TO COROBRICK, DROP OFF, PROCEED TO EAST-DRIEFONTEIN ROAD, DROP OFF, PROCEED TO WEST-DRIEFONTEIN ROAD, DROP OFF, PROCEED TO FOURWAY STOP, TURN RIGHT INTO AGNEW ROAD, PROCEED OVER RAILWAY LINE INTO AGATE STREET, PROCEED PASS ANNAN ROAD, THEN TURN INTO ONXY AVENUE, AND THEN TURN LEFT INTO CARLETONVILLE TAXI RANK, DROP OFF AND LOAD AND BACK THE SAME ROUTE
- 7.1.1.2 BEKKERSDAL MAIN TAXI RANK KHOMO-EA-HLABA (Origin), LENASIA & BARA MAIN TAXI RANK (STATRADE ROUTE MALL) (Destination) - GPWRDMGWTS0521(1000141001H200050390)FROM BEKKERSDAL MAIN RANK, RIGHT INTO KHOMO-EA-HLABA STREET, LOAD, THEN TURN LEFT INTO R28, THEN TURN LEFT INTO N12 LEADING TO JOHANNESBURG, THEN TURN RIGHT INTO R558 LEADING TO LENASIA, THEN TURN LEFT AND PROCEED OVER THE RAILWAY CROSSING, PROCEED TO MAIN RANK TRADE ROUTE MALL, DROP OFF, THEN BACK TO N12 LEADING TO JOHANNESBURG, THEN TURN LEFT INTO OLD POTCHEFSTROOM ROAD, STRAIGHT, PASS PROTEA GARDENS MALL, DROP OFF, PROCEED TO MOROKA POLICE STATION, DROP OFF ALONG THE ROAD, PROCEED TO PIMVILLE, DROP OFF, PROCEED TO BARAGWANATH TAXI RANK, DROP OFF AND LOAD AND RETURN THE SAME ROUTE.
- 7.1.1.2 BEKKERSDAL MAIN TAXI RANK KHOMO-EA-HLABA (Origin), WESTERN AREAS MINE MAIN TAXI RANK (Destination) - GPWRDMGWTS0517(1000141001GV00050391)FROM BEKKERSDAL MAIN RANK KHOMO-EA-HLABA STREET, LOAD,TURN LEFT INTO R28 PROCEED, PROCEED PAST SIMUNYE SETTLEMENT, PROCEED TO FOUR WAY STOP, DROP OFF AND LOAD THEN TURN LEFT INTO N12, THEN TURN RIGHT INTO A PRIVATE ROAD LEADING STRAIGHT TO WESTERN AREAS MINE TAXI RANK, DROP OFF AND LOAD AND RETURN THE SAME ROUTE
- 7.1.1.2 BEKKERSDAL MAIN TAXI RANK KHOMO-EA-HLABA (Origin), LERATON HOSPITAL TAXI RANK (Destination) -GPWRDMGWTS0531(1000141001H910050388)FROM BEKKERSDAL MAIN RANK, LOAD, TURN LEFT INTO KHOMO-EA-HLABA STREET, TURN LEFT INTO PANYA-PANYA STREET, PROCEED TO THE NORTH WEST EXIT, TURN RIGHT INTO THE ROAD BETWEEN R28 & R558, THEN STRAIGHT AND TURN LEFT INTO R559. THEN STRAIGHT AND PASS A FOURWAY STOP, AND LEFT INTO LERATONG HOSPITAL MAIN TAXI RANK, DROP OFF AND LOAD.

AND RETURN SAME ROUTE

- 7.1.1.2 BEKKERSDAL MAIN TAXI RANK KHOMO-EA-HLABA (Origin), COOKE 1, 2,3 & DOORNKOP MINE TAXI RANK (Destination) - GPWRDMGWTS0530(1000141001HA10050389)FROM BEKKERSDAL MAIN RANK, LOAD, TURN LEFT INTO KHOMO-EA-HLABA STREET, TURN LEFT INTO PANYA-PANYA STREET, THEN PROCEED TOWARDS THE NORTH-WEST, EXIT INTO THE ROAD BETWEEN R28 & R559, THEN TURN RIGHT INTO COOKE 2 MINE RANK, DROP OFF AND LOAD, PROCEED TO COOKE 3 MINE RANK, DROP OFF AND LOAD,PROCEED TO COOKE 1 MINE RANK, DROP OFF AND LOAD,RETURN BACK TO R559, PROCEED AND TURN LEFT INTO R558, PROCEED AND RETURN THE SAME ROUTE TO BEKKERSDAL
- 7.1.1.2 BEKKERSDAL MAIN TAXI RANK KHOMO-EA-HLABA (Origin), ELISBURG MINE TAXI RANK (Destination) -GPWRDMGWTS0537(1000141001GW00050386)FROM BEKKERSDAL MAIN RANK, LOAD, TURN LEFT INTO KHOMO-EA-HLABA STREET, PROCEED AND TURN LEFT INTO R28,TURN RIGHT INTO N12, PROCEED STRAIGHT UNTIL TURNING RIGHT INTO ROAD PASSING HILLSHAVEN, TURN LEFT INTO ROAD LEADING TO ELISBURG MINE TAXI RANK, DROP OFF AND LOAD AND RETURN BACK TO BEKKERSDAL PASS WESTONARIA
- 7.1.1.2 BEKKERSDAL MAIN TAXI RANK KHOMO-EA-HLABA (Origin), VENTERSPOST AND TOWNSHIP PICK UP POINT NEXT TO POST OFFICE (Destination) - GPWRDMGWTS0532(1000141001H100050387)FROM BEKKERSDAL MAIN RANK, LOAD, TURN LEFT INTO KHOMO-EA-HLABA STREET, PROCEED STRAIGHT AND PASS THE R28, TURN RIGHT INTO A ROAD LEADING TO VENTERSPOST, PROCEED AND DROP OFF AT STOP SIGN, TURN RIGHT INTO VENTERSPOST PRIVATE ROAD, PROCEED AND ENTER VENTERSPOST TOWNSHIP TEMPORARY TAXI RANK NEXT TO POST OFFICE, DROP OFF AND LOAD. RETURN BACK THE SAME ROUTE
- 7.1.1.2 BEKKERSDAL MAIN TAXI RANK KHOMO-EA-HLABA (Origin), LEEUDOORN MINE TAXI RANK (Destination) -GPWRDMGWTS0533(1000141001GY00050382)FROM BEKKERSDAL MAIN RANK, LOAD, TURN LEFT INTO KHOMO-EA-HLABA STREET, PROCEED AND TURN LEFT INTO R28, THEN TURN RIGHT INTO N12, TURN LEFT INTO PRIVATE ROAD PASSING GLENHARVIE, THEN TURN RIGHT INTO LEEUDORN MINE TAXI RANK, DROP OFF AND LOAD. AND RETURN SAME ROUTE
- 7.1.1.2 BEKKERSDAL MAIN TAXI RANK KHOMO-EA-HLABA (Origin), LIBANON MINE TAXI RANK (Destination) -GPWRDMGWTS0534(1000141001GZ00050383)FROM BEKEKRSDAL MAIN RANK, LOAD, TURN LEFT INTO KHOMO-EA-HLABA STREET, PROCEED AND TURN LEFT INTO R28, TURN RIGHT INTO VANDERBIJL STREET, TURN LEFT AND PROCEED OVER RAILWAY LINE, TURN RIGHT INTO BRIDGES STREET, THEN PROCEED STRAIGHT TO LIBANON MINE TAXI RANK, DROP OFF AND LOAD RETURN USING SAME ROUTE BACK TO BEKKERSDAL
- 7.1.1.3 BEKKERSDAL MAIN TAXI RANK KHOMO-EA-HLABA (Origin), KLOOF MINE TAXI RANK (Destination) -GWRDMGWTS0536(1000141001GX00050384)FROM BEKKERSDAL MAIN RANK, LOAD, TURN LEFT INTO KHOMO-EA-HLABA STREET, PROCEED AND TURN LEFT INTO R28, TURN RIGHT INTO N12, THEN TURN LEFT INTO ROAD PASSING GLENHARVIE, THEN TURN LEFT INTO PRIVATE ROAD LEADING STRAIGHT TO KLOOF MINE TAXI RANK, DROP OFF AND LOAD AND RETURN BACK SAME ROUTE
- 7.1.1.3 BEKKERSDAL MAIN TAXI RANK KHOMO-EA-HLABA (Origin), CARLETONVILLE MAIN TAXI RANK (Destination) -GPWRDMGWTS0535(10001410000M10050385)FROM BEKKERSDAL MAIN RANK, LOAD, TURN LEFT INTO KHOMO-EA-HLABA STREET, PROCEED AND TURN LEFT INTO R28, PROCEED TILL FOUR-WAY STOP (JHB-POTCH), TURN RIGHT INTO N12 WEST, PROCEED AND TURN RIGHT INTO R501, PROCEED UNTIL FOUR-WAY STOP, TURN RIGHT INTO ADNEW STREET, PROCEED OVER RAILWAY LINE INTO AGATE STREET, PROCEED ACROSS ANNAN ROAD, PROCEED INTO ONXY AVENUE, THEN TURN LEFT INTO CARLETONVILLE TAXI RANK, DROP OFF AND LOAD AND BACK THE SAME ROUTE
- 7.1.1.3 BEKKERSDAL MAIN TAXI RANK KHOMO-EA-HLABA (Origin), POORTJIE MAIN TAXI RANK (Destination) -GPWRDMGWTS0516(1000141001H000050380)FROM BEKKERSDAL MAIN RANK KHOMO-EA-HLABA STREET, LOAD, TURN LEFT INTO R28, PROCEED PAST SIMUNYE SETTLEMENT, PROCEED PASS FOUR WAY STOP, PROCEED ALONG R28 TO ENGEN GARAGE, DROP OFF AND PICK UP, THEN PROCEED STRAIGHT ALONG A ROAD LEADING TO VEREENIGING THEN TURN LEFT INTO A ROAD LEADING TO POORTJIE TAXI RANK, DROP OFF AND LOAD AND RETURN THE SAME ROUTE.
- 7.1.1.3 WESTONARIA MAIN TAXI RANK (DAVIES STREET) (Origin), WESTERN AREAS MINE MAIN TAXI RANK (Destination) - GPWRDMGWTS0508(1000141001GV00050381)FROM WESTONARIA DAVIES STREET RANK, LOAD, PROCEED INTO PRESIDENT STREET, PROCEED INTO VAN RIEBECK STREET, PROCEED INTO NEPTUNUS STREET, THEN 28

TURN RIGHT INTO R28, PROCEED AND TURN LEFT INTO N12, THEN TURN RIGHT INTO A PRIVATE ROAD LEADING STRAIGHT TO WESTERN AREAS MINE TAXI RANK, DROP OFF AND LOAD AND RETURN THE SAME ROUTE.

3) 1643 MZAMOMUHLE STREET, SIMUNYE, WESTONARIA, 1779 GREATER WESTONARIA

Gazette Number: WR30 (18 Apr 2012)

TRANSPORT SERVICES

5) 1 x 14 (Seating)

- 1) AOGPGP0110075 2) NJ MUNWANA 6801026924089
- 4) not available New OL
- 6)
- 7.1.) Proposed List of Routes
- 7 1 1) Minibus taxi-type service
- 7.1.1.1. BEKKERSDAL MAIN TAXI RANK KHOMO-EA-HLABA (Origin), ELISBURG MINE TAXI RANK (Destination) -GPWRDMGWTS0518(1000141001GW00050379)FROM BEKKERSDAL MAIN RANK INTO KHOMO-EA-HLABA STREET, LOAD; PROCEED TO R28 ROAD, TURN LEFT INTO R28, THEN PROCEED STRAIGHT AND CROSS THE FOUR WAY STOP, DROP OFF AND PICK UP, THEN TURN RIGHT INTO A ROAD WHICH PASSES HILLSHAVEN, THEN TURN LEFT INTO A ROAD LEADING TOWARD THE MINE AND TURN LEFT INTO A PRIVATE MINE ROAD LEADING TO ELISBURG MINE RANK
 - AND RETURN THE SAME ROUTE
- 7.1.1.2. BEKKERSDAL MAIN TAXI RANK KHOMO-EA-HLABA (Origin), POORTJIE MAIN TAXI RANK (Destination) -GPWRDMGWTS0516(1000141001H000050380)FROM BEKKERSDAL MAIN RANK KHOMO-EA-HLABA STREET, LOAD, TURN LEFT INTO R28, PROCEED PAST SIMUNYE SETTLEMENT, PROCEED PASS FOUR WAY STOP, PROCEED ALONG R28 TO ENGEN GARAGE, DROP OFF AND PICK UP, THEN PROCEED STRAIGHT ALONG A ROAD LEADING TO VEREENIGING THEN TURN LEFT INTO A ROAD LEADING TO POORTJIE TAXI RANK, DROP OFF AND LOAD AND RETURN THE SAME ROUTE.
- 7.1.1.3. WESTONARIA MAIN TAXI RANK (DAVIES STREET) (Origin), WESTERN AREAS MINE MAIN TAXI RANK (Destination) - GPWRDMGWTS0508(1000141001GV00050381)FROM WESTONARIA DAVIES STREET RANK, LOAD, PROCEED INTO PRESIDENT STREET, PROCEED INTO VAN RIEBECK STREET, PROCEED INTO NEPTUNUS STREET, THEN TURN RIGHT INTO R28, PROCEED AND TURN LEFT INTO N12, THEN TURN RIGHT INTO A PRIVATE ROAD LEADING STRAIGHT TO WESTERN AREAS MINE TAXI RANK, DROP OFF AND LOAD AND RETURN THE SAME ROUTE.
- 7.1.1.4. BEKKERSDAL MAIN TAXI RANK KHOMO-EA-HLABA (Origin), LEEUDOORN MINE TAXI RANK (Destination) -GPWRDMGWTS0533(1000141001GY00050382)FROM BEKKERSDAL MAIN RANK, LOAD, TURN LEFT INTO KHOMO-EA-HLABA STREET, PROCEED AND TURN LEFT INTO R28, THEN TURN RIGHT INTO N12, TURN LEFT INTO PRIVATE ROAD PASSING GLENHARVIE, THEN TURN RIGHT INTO LEEUDORN MINE TAXI RANK, DROP OFF AND LOAD. AND RETURN SAME ROUTE
- 7.1.1.5. BEKKERSDAL MAIN TAXI RANK KHOMO-EA-HLABA (Origin), LIBANON MINE TAXI RANK (Destination) -GPWRDMGWTS0534(1000141001GZ00050383)FROM BEKEKRSDAL MAIN RANK, LOAD, TURN LEFT INTO KHOMO-EA-HLABA STREET, PROCEED AND TURN LEFT INTO R28, TURN RIGHT INTO VANDERBIJL STREET, TURN LEFT AND PROCEED OVER RAILWAY LINE, TURN RIGHT INTO BRIDGES STREET, THEN PROCEED STRAIGHT TO LIBANON MINE TAXI RANK, DROP OFF AND LOAD RETURN USING SAME ROUTE BACK TO BEKKERSDAL
- 7.1.1.6. BEKKERSDAL MAIN TAXI RANK KHOMO-EA-HLABA (Origin), KLOOF MINE TAXI RANK (Destination) -GWRDMGWTS0536(1000141001GX00050384)FROM BEKKERSDAL MAIN RANK, LOAD, TURN LEFT INTO KHOMO-EA-HLABA STREET, PROCEED AND TURN LEFT INTO R28, TURN RIGHT INTO N12, THEN TURN LEFT INTO ROAD PASSING GLENHARVIE, THEN TURN LEFT INTO PRIVATE ROAD LEADING STRAIGHT TO KLOOF MINE TAXI RANK, DROP OFF AND LOAD AND RETURN BACK SAME ROUTE
- 7.1.1.7. BEKKERSDAL MAIN TAXI RANK KHOMO-EA-HLABA (Origin), CARLETONVILLE MAIN TAXI RANK (Destination) -GPWRDMGWTS0535(10001410000M10050385)FROM BEKKERSDAL MAIN RANK, LOAD, TURN LEFT INTO KHOMO-EA-HLABA STREET, PROCEED AND TURN LEFT INTO R28, PROCEED TILL FOUR-WAY STOP (JHB-POTCH), TURN RIGHT INTO N12 WEST, PROCEED AND TURN RIGHT INTO R501, PROCEED UNTIL FOUR-WAY STOP, TURN RIGHT INTO ADNEW STREET, PROCEED OVER RAILWAY LINE INTO AGATE STREET, PROCEED ACROSS ANNAN ROAD, PROCEED INTO ONXY AVENUE, THEN TURN LEFT INTO CARLETONVILLE TAXI RANK, DROP OFF AND LOAD AND BACK THE SAME ROUTE
- 7.1.1.8. BEKKERSDAL MAIN TAXI RANK KHOMO-EA-HLABA (Origin), ELISBURG MINE TAXI RANK (Destination) -GPWRDMGWTS0537(1000141001GW00050386)FROM BEKKERSDAL MAIN RANK, LOAD, TURN LEFT INTO KHOMO-EA-HLABA STREET, PROCEED AND TURN LEFT INTO R28,TURN RIGHT INTO N12, PROCEED STRAIGHT UNTIL TURNING RIGHT INTO ROAD PASSING HILLSHAVEN, TURN LEFT INTO ROAD LEADING TO ELISBURG

1

MINE TAXI RANK, DROP OFF AND LOAD AND RETURN BACK TO BEKKERSDAL PASS WESTONARIA

- 7.1.1.9. BEKKERSDAL MAIN TAXI RANK KHOMO-EA-HLABA (Origin), VENTERSPOST AND TOWNSHIP PICK UP POINT NEXT TO POST OFFICE (Destination) - GPWRDMGWTS0532(1000141001H100050387)FROM BEKKERSDAL MAIN RANK, LOAD, TURN LEFT INTO KHOMO-EA-HLABA STREET, PROCEED STRAIGHT AND PASS THE R28, TURN RIGHT INTO A ROAD LEADING TO VENTERSPOST, PROCEED AND DROP OFF AT STOP SIGN, TURN RIGHT INTO VENTERSPOST PRIVATE ROAD, PROCEED AND ENTER VENTERSPOST TOWNSHIP TEMPORARY TAXI RANK NEXT TO POST OFFICE, DROP OFF AND LOAD. RETURN BACK THE SAME ROUTE
- 7.1.1.1 BEKKERSDAL MAIN TAXI RANK KHOMO-EA-HLABA (Origin), LERATON HOSPITAL TAXI RANK (Destination) -GPWRDMGWTS0531(1000141001H910050388)FROM BEKKERSDAL MAIN RANK, LOAD, TURN LEFT INTO KHOMO-EA-HLABA STREET, TURN LEFT INTO PANYA-PANYA STREET, PROCEED TO THE NORTH WEST EXIT, TURN RIGHT INTO THE ROAD BETWEEN R28 & R558, THEN STRAIGHT AND TURN LEFT INTO R559. THEN STRAIGHT AND PASS A FOURWAY STOP, AND LEFT INTO LERATONG HOSPITAL MAIN TAXI RANK, DROP OFF AND LOAD.

AND RETURN SAME ROUTE

- 7.1.1.1 BEKKERSDAL MAIN TAXI RANK KHOMO-EA-HLABA (Origin), COOKE 1, 2,3 & DOORNKOP MINE TAXI RANK (Destination) - GPWRDMGWTS0530(1000141001HA10050389)FROM BEKKERSDAL MAIN RANK, LOAD, TURN LEFT INTO KHOMO-EA-HLABA STREET, TURN LEFT INTO PANYA-PANYA STREET, THEN PROCEED TOWARDS THE NORTH-WEST, EXIT INTO THE ROAD BETWEEN R28 & R559, THEN TURN RIGHT INTO COOKE 2 MINE RANK, DROP OFF AND LOAD, PROCEED TO COOKE 3 MINE RANK, DROP OFF AND LOAD,PROCEED TO COOKE 1 MINE RANK, DROP OFF AND LOAD,RETURN BACK TO R559, PROCEED AND TURN LEFT INTO R558, PROCEED AND RETURN THE SAME ROUTE TO BEKKERSDAL
- 7.1.1.1 BEKKERSDAL MAIN TAXI RANK KHOMO-EA-HLABA (Origin), LENASIA & BARA MAIN TAXI RANK (STATRADE ROUTE MALL) (Destination) - GPWRDMGWTS0521(1000141001H200050390)FROM BEKKERSDAL MAIN RANK, RIGHT INTO KHOMO-EA-HLABA STREET, LOAD, THEN TURN LEFT INTO R28, THEN TURN LEFT INTO N12 LEADING TO JOHANNESBURG, THEN TURN RIGHT INTO R558 LEADING TO LENASIA, THEN TURN LEFT AND PROCEED OVER THE RAILWAY CROSSING, PROCEED TO MAIN RANK TRADE ROUTE MALL, DROP OFF, THEN BACK TO N12 LEADING TO JOHANNESBURG, THEN TURN LEFT INTO OLD POTCHEFSTROOM ROAD, STRAIGHT, PASS PROTEA GARDENS MALL, DROP OFF, PROCEED TO MOROKA POLICE STATION, DROP OFF ALONG THE ROAD, PROCEED TO PIMVILLE, DROP OFF, PROCEED TO BARAGWANATH TAXI RANK, DROP OFF AND LOAD AND RETURN THE SAME ROUTE.
- 7.1.1.1 BEKKERSDAL MAIN TAXI RANK KHOMO-EA-HLABA (Origin), WESTERN AREAS MINE MAIN TAXI RANK (Destination) - GPWRDMGWTS0517(1000141001GV00050391)FROM BEKKERSDAL MAIN RANK KHOMO-EA-HLABA STREET, LOAD, TURN LEFT INTO R28 PROCEED, PROCEED PAST SIMUNYE SETTLEMENT, PROCEED TO FOUR WAY STOP, DROP OFF AND LOAD THEN TURN LEFT INTO N12, THEN TURN RIGHT INTO A PRIVATE ROAD LEADING STRAIGHT TO WESTERN AREAS MINE TAXI RANK, DROP OFF AND LOAD AND RETURN THE SAME ROUTE
- 7.1.1.1 BEKKERSDAL MAIN TAXI RANK KHOMO-EA-HLABA (Origin), WESTONARIA MAIN TAXI RANK (EDWARD STREET) (Destination) - GPWRDMGWTS0505(1000141001GU00050392)FROM BEKKERSDAL MAIN TAXI RANK, LOAD, TURN RIGHT INTO KHOMO-EA-HLABA STREET, PROCEED AND TURN LEFT INTO R28, PROCEED AND TURN RIGHT INTO VAN DER BEIJL STREET. DROP OFF AND PICK UP, PROCEED TO GRINAKER, DROP OFF AND PICK UP, THEN TURN LEFT TO RAILWAY CROSSING, THEN TURN RIGHT INTO INDUSTRIAL AREA INTO DARFCALL STREET, PROCEED AND TURN LEFT INTO EDWARD AVENUE, PROCEED AND TURN RIGHT INTO THE WESTONARIA EDWARD STREET TAXI RANK. DROP OFF AND LOAD.

RETURN THE SAM EROUTE

ALTERNATIVELY: FROM R28, DROP OFF AT REAKAGA ROAD, PROCEED AND TURN BACK INTO EDWARD STREET, PROCEED ON EDWARD AND DROP OFF ALONG THE ROAD, PROCEED UNTIL YOU EBTER THE WESTONARION EDWARD STREET TAXI RANK

RETURN: TURN RIGHT INTO FORBES STREET, TURN LEFT INTO BOTHA STREET, TURN RIGHT INTO EDWARD STREET, AND PROCEED THROUGH THE SAME ROUTE TO BEKKERSDAL MAIN TAXI RANK.

7.1.1.1 BEKKERSDAL MAIN TAXI RANK KHOMO-EA-HLABA (Origin), CARLETONVILLE MAIN TAXI RANK (Destination) -GPWRDMGWTS0529(10001410000M10050393)FROM BEKKERSDAL TAXI RANK ON KHOMO-EA-HLABA STREET, LOAD, TURN LEFT INTO R28, PROCEED PAST SIMUNYE SETTLEMENT UNTIL FOURWAY STOP (JOHANNESBURG-POTCHEFSTROOM). TURN RIGHT INTO N12 WEST, PROCEED AND TURN RIGHT INTO R501, PROCEED TO COROBRICK, DROP OFF, PROCEED TO EAST-DRIEFONTEIN ROAD, DROP OFF, PROCEED TO WEST-DRIEFONTEIN ROAD, DROP OFF, PROCEED TO FOURWAY STOP, TURN RIGHT INTO AGNEW ROAD, PROCEED OVER RAILWAY LINE INTO AGATE STREET, PROCEED PASS ANNAN ROAD, THEN TURN INTO ONXY AVENUE, AND THEN TURN LEFT INTO CARLETONVILLE TAXI RANK, DROP OFF AND LOAD AND BACK THE SAME ROUTE

- 7.1.1.1 BEKKERSDAL MAIN TAXI RANK KHOMO-EA-HLABA (Origin), JOHANNESBURG WANDERES MAIN RANK (Destination) - GPWRDMGWTS0524(1000141001H600050394)FROM BEKKERSDAL TAXI RANK, LOAD, PROCEED INTO KHOMO-EA-HLABA STREET, PROCEED PASS BEKKERSDAL WEST CLINIC UNTIL STOP SIGN, TURN RIGHT INTO R28. AT THE FOUR-WAY STOP, TURN LEFT INTO N12, PROCEED PASS ZUURBEKOM GARAGE, DROP OFF AND PICK UP, PROCEED TO LENZ N12 ROBOT, DROP OFF ALONG THE ROAD, PROCEED PASS THE SOWETO TURN-OFF, PROCEED ON N12, TURN LEFT INTO M2 EAST AND THEN TURN INTO RISSIK STREET. TURN RIGHT INTO BREE STREET AND THEN TURN LEFT INTO WANDERERS STREET, PROCEED AND ENTER WANDERES TAXI RANK. DROP OFF AND LOAD AND BACK THE SAME ROUTE.
- 7.1.1.1 BEKKERSDAL MAIN TAXI RANK KHOMO-EA-HLABA (Origin), MACHAENENG TAXI RANK (Destination) -GPWRDMGWTS0547(1000141001H800050395)FROM BEKKERSDAL TAXI RANK, LOAD, TURN LEFT INTO KHOMO-EA-HLABA STREET, PROCEED AND TURN LEFT INTO R28 TO VEREENIGING, PROCEED AND PASS THE JHB-POTCH FOUR-WAY STOP. PROCEED ON R28 AND TURN LEFT INTO GOLDEN HIGHWAY, AND TURN RIGHT INTO EVATON. COLLECT HAWKERS FROM THE FOLLOWING ADDRESS – 293 AVENDAL RD, 276 BATES ROAD, 293 WEST ROAD, 380 AVONDAL ROAD, 277 AVONDAL RD BACK THE SAME ROUTE
- 7.1.1.1 WESTONARIA MAIN TAXI RANK (FORGES STREET) (Origin), RANDFONTEIN STATION MAIN TAXI RANK (Destination) - GPWRDMGWTS0501(1001GT1001G110050397)FROM WESTONARIA FORBES STREET MAIN TAXI RANK, LOAD, PROCEED INTO FORBES STREET, PROCEED INTO BOTHA STREET, PROCEED TO EDWARD STREET, PROCEED INTO R28, DROP-OFF AND LOAD NEXT TO SEGAETSHO ROAD, PROCEED TO NGQONYELA STREET, DROP -OFF AND PICK UP, PROCEED TO FOUR WAYS STOP, DROP OFF, PROCEED TO RANDFONTEIN MAIN REEF ROAD AND THEN TURN LEFT INTO TWEEDE STREET, TURN RIGHT INTO VILLAGE STREET, DROP OFF, PROCEED TO SUTHERLAND STREET, TURN RIGHT INTO RANDFONTEIN STATION MAIN TAXI RANK, DROP OFF AND LOAD. RETURN THE SAME ROUTE
- 7.1.1.1 BEKKERSDAL MAIN TAXI RANK KHOMO-EA-HLABA (Origin), RANDFONTEIN STATION MAIN TAXI RANK (Destination) - GPWRDMGWTS0525(1000141001G110050398)FROM KHOMO-EA-HLABA STREET, LOAD, TURN RIGHT INTO R28 TO RANDFONTEIN, PROCEED TO PELZVALLEY ROAD, DROP OFF AND PICK UP ALONG THE ROAD, PROCEED TO SEGAETSHO ROAD, DROP OFF AND PICK UP, PROCEED TO NGQONYELA STREET, DROP OFF AND PICK UP, PROCEED TO FOUR WAY STOP, DROP OFF, PROCEED TO RANDFONTEIN MAIN REEF ROAD, TURN LEFT INTO TWEEDE STREET, AND TURN RIGHT INTO VILLAGE STREET, DROP OFF, PROCEED TO SUTHERLAND STREET, TURN LEFT AND ENTER RANDFONTEIN STATION MAIN TAXI RANK, DROP OFF AND LOAD AND RETURN SAME ROUTE.
- 7.1.1.2 WESTONARIA MAIN TAXI RANK (DAVIES STREET) (Origin), LEEUDOORN MINE TAXI RANK (Destination) -GPWRDMGWTS0512(1000VO1001GY00050399)FROM WESTONARIA DAVIES STREET MAIN RANK, LOAD, TURN LEFT INTO PRESIDENT STEIN STREET, PROCEED AND TURN RIGHT INTO VAN BIEBEEK STREET, TURN RIGHT INTO JAN BLIGNAUT ROAD, PROCEED AND JOIN N12 LEADING TO POTCEFSTROOM, THEN TURN LEFT INTO A PRIVATE ROAD, DROP OFF AND LOAD, PROCEED PASS GLENHARVIE, THEN TURN RIGHT INTO A PRIVATE ROAD LEADING TO LEEUDORN MINE TAXI RANK, DROP OFF AND LOAD AND RETURN THE SAME ROUTE
- 7.1.1.2 WESTONARIA MAIN TAXI RANK (DAVIES STREET) (Origin), POORTJIE MAIN TAXI RANK (Destination) -GPWRDMGWTS0515(1000VO1001H000050400)FROM WESTONARIA DAVIES STREET RANK, LOAD, PROCEED INTO PRESIDENT STREET, PROCEED INTO NEPTUNUS STREET, THEN TURN RIGHT INTO R28, PROCEED PASS FOUR WAY STOP, ALONG R28 DROP OFF, PROCEED TO ENGEN GARAGE DROP OFF AND PICK UP, PROCEED TO JACHFONTEIN, DROP OFF AND PICK UP, PROCEED AND TURN LEFT INTO A ROAD LEADING TO POORTJIE MAIN RANK, DROP OFF AND LOAD AND RETURN THE SAME ROUTE
- 7.1.1.2 BEKKERSDAL MAIN TAXI RANK KHOMO-EA-HLABA (Origin), WESTERN AREAS MINE MAIN TAXI RANK (Destination) - GPWRDMGWTS0538(1000VO1001GV00050401)FROM BEKKERSDAL MAIN TAXI RANK, LOAD, TURN LEFT INTO KHOMO-EA-HLABA STREET, TURN LEFT INTO R28, PROCEED PAST SIMUNYE SETTLEMENT, TURN LEFT INTO N12, THEN TURN RIGHT INTO PRIVATE ROAD LEADING TO WESTERN AREAS MINE TAXI RANK, DROP OFF AND LOAD. AND RETURN THE SAME ROUTE
- 7.1.1.2 WESTONARIA MAIN TAXI RANK (DAVIES STREET) (Origin), ELISBURG MINE TAXI RANK (Destination) -GPWRDMGWTS0509(1000VO1001GW00050402)FROM WESTONARIA DAVIES STREET RANK, LOAD, PROCEED

INTO PRESIDENT STREET, PROCEED INTO VAN RIEBEECK STREET, PROCEED INTO NEPTUNUS STREET, THEN TURN RIGHT INTO R28, PROCEED PASS FOUR WAY STOP, DROP OFF AND PICK UP ALONG R28, PROCEED INTO R28 ROAD LEADING TO VEREENIGING, THEN TURN RIGHT INTO A PRIVATE ROAD PASSING HILLSHAVEN, DROP OFF AND PICK UP, THEN PROCEED INTO D1520 ROAD, TURN LEFT INTO A PRIVATE ROAD LEADING TO ELISBURG MINE TAXI RANK. DROP OFF AND LOAD AND RETURN THE SAME ROUTE.

7.1.1.2 WESTONARIA MAIN TAXI RANK (DAVIES STREET) (Origin), LENASIA & BARA STATION MAIN TAXI RANK (TRADE ROUTE MALL) (Destination) - GPWRDMGWTS0522(1000VO1001H300050403)FROM WESTONARIA DAVIES STREET RANK, LOAD, PROCEED INTO PRESIDENT STREET, PROCEED INTO VAN RIEBEECK STREET, PROCEED INTO NEPUTUNUS STREET, TURN RIGHT INTO R28, THEN LEFT INTO N12, PROCEED TO ZUURBEKOM GARAGE, DROP OFF AND LOAD, PROCEED INTO R558, LEADING TO LENASIA, PROCEED OVER THE RAILWAY CROSSING, PROCEED TO TRADE ROUTE MALL MAIN RANK, DROP OFF BACK, RETURN BACK TO N12 LEADING TO JOHANNESBURG, THEN TURN LEFT INTO OLD POTCHEFSTROOM ROAD, PROCEED TO PROTEA GARDEN MALL, DROP OFF, PROCEED TO MOROKA POLICE STATION, DROP OFF ALONG THE ROAD, PROCEED TO PIMVILLE, DROP OFF ALONG THE ROAD, PROCEED TO BARAGWANATH TAXI RANK, DROP OFF AND LOAD.

AND RETURN THE SAME ROUTE

- 7.1.1.2 WESTONARIA MAIN TAXI RANK (DAVIES STREET) (Origin), KLOOF MINE TAXI RANK (Destination) -GPWRDMGWTS0510(1000VO1001GX00050404)FROM WESTONARIA DAVIES STREET TAXI RANK, LOAD, TURN LEFT INTO PRESIDENT STYN STREET, TURN RIGHT INTO VAN RIEBEECK STREET, TURN RIGHT INTO JAN BLIGNAUT STREET, THEN TURN RIGHT INTO N12 LEADING TO POTCHEFSTROOM, THEN TURN LEFT INTO A PRIVATE ROAD, DROP OFF AND PICK UP, TURN LEFT INTO BURNSKLOOF DRIVE, DROP OFF NEXT TO TOTAL GARAGE, PROCEED AND TURN LEFT INTO WATERKLOOF STREET, PROCEED PASS FOURWAY STOP, TURN RIGHT INTO BLOMSKLOOF DRIVE, PROCEED AND DROP OFF AND PICK UP AT SPAR, PROCEED AND TURN RIGHT INTO BLOMSKLOOF STREET, DROP OFF, PROCEED AND TURN LEFT INTO PROTEA AVENUE, DROP OFF, TURN BACK AT PINE STREET AND RETURN ALONG PROTEA AVENUE, TURN LEFT INTO GLENHARVIE ROAD, PROCEED PASS KLOOF MINE MAIN OFFICES, PROCEED AND TURN LEFT INTO KLOOF OLD POST OFFICES, PROCEED AND TURN RIGHT INTO THE MINE MAIN GATE, PROCEED INTO THE MINE TAXI RANK, DROP OFF AND LOAD.RETURN THE SAME ROUTE
- 7.1.1.2 WESTONARIA MAIN TAXI RANK (EDWARD STREET) (Origin), COOKE 3 MINE TAXI RANK (Destination) -GPWRDMGWTS0527(1001GU1001HB10050405)FROM WESTONARIA EDWARD STREET MAIN TAXI RANK, LOAD, TURN RIGHT FORBES STREET, PROCEED AND TURN LEFT INTO VAN REEBIEK STREET, TURN LEFT INTO NEPTUNUS STREET, TURN RIGHT INTO R28, TURN LEFT INTO N12, PROCEED PASS SIMUNYE EXT 4, TURN LEFT INTO COOK SECTION PRIVATE RD, PROCEED ACROSS RAILWAY LINE, PROCEED AND ENTER COOK 3 MINE TAXI RANK, DROP OFF AND LOAD. RETURN THE SAME ROUTE
- 7.1.1.2 WESTONARIA MAIN TAXI RANK (DAVIES STREET) (Origin), VENTERSPOST AND TOWNSHIP PICK UP POINT NEXT TO POST OFFICE (Destination) - GPWRDMGWTS0520(1001GU1001H100050406)FROM WESTONARIA FORBES RANK, LOAD, TURN LEFT INTO FORBES STREET, THEN LEFT INTO CONDRINGTON STREET, THEN RIGHT OVER THE RAILWAY CROSSING, PROCEED AND TURN LEFT INTO VANDERBIJL STREET, PROCEED STRAIGHT TO VENTERPOST MINE, DROP OFF AND LOAD, THEN PROCEED TO VENTERPOST TOWNSHIP, DROP OFF AND LOAD. AND RETURN THE SAME ROUTE.
- 7.1.1.2 WESTONARIA MAIN TAXI RANK (DAVIES STREET) (Origin), RANDFONTEIN STATION MAIN TAXI RANK (Destination) - GPWRDMGWTS0526(1001GT1001G110050407)FROM FORBES STREET TAXI RANK, LOAD, PROCEED INTO FORBES STREET, PROCEED INTO BOTHA STREET, PROCEED UP TO EDWARDS STREET, TURN RIGHT INTO R28, PROCEED TO PEZVALLEY ROAD, DROP OFF, PROCEED TO SEGAETSHO ROAD DROP OFF, PROCEED TO NGQONYELA STREET, DROP OFF, PROCEED TO FOUR-WAY STOP, DROP OFF, PROCEED TO MAIN REEF ROAD IN RANDFONTEIN, TURN LEFT INTO TWEEDE STREET, TURN RIGHT INTO VILLAGE STREET, DROP OFF, PROCEED TO SUTHERLAND STREET, TURN LEFT INTO RANDFONTEIN STATION TAXI RANK, DROP OFF AND LOAD AND RETURN THE SAME ROUTE.
- 7.1.1.2 BEKKERSDAL MAIN TAXI RANK KHOMO-EA-HLABA (Origin), LEEUDOORN MINE TAXI RANK (Destination) -GPWRDMGWTS0511(1001H51001GY00051613)FROM BEKKERSDAL MAIN TAXI RANK, LOAD, TURN RIGHT INTO KHOMO-EA-HLABA STREET, PROCEED TO R28 ROAD, TURN LEFT INTO R28, THEN TURN RIGHT INTO N12, LEADING TO POTCHEFSTROOM, THEN TURN LEFT INTO A PRIVATE ROAD, DROP OFF AND LOAD, PROCEED PASS GLENHARVIE, THEN TURN RIGHT INTO A PRIVATE ROAD LEADING TO LEEUDORN MINE TAXI RANK DROP OFF AND LOAD AND RETURN THE SAME ROUTE.
- 7.1.1.3 WESTONARIA MAIN TAXI RANK (DAVIES STREET) (Origin), LIBANON MINE TAXI RANK (Destination) -GPWRDMGWTS0514(1000VO1001GZ00051614)FROM WESTONARIA DAVIES STREET TAXI RANK, LOAD, TURN

LEFT INTO PRESIDENT STYN STREET, TURN RIGHT INTO BOTHA STREET WHICH JOINS BRIDGES STREET, THEN PROCEED STRAIGHT TO LIBANON MINE TAXI RANK. DROP OFF AND LOAD. AND RETURN THE SAME ROUTE

- 7.1.1.3 WESTONARIA MAIN TAXI RANK (DAVIES STREET) (Origin), CARLETONVILLE MAIN TAXI RANK (Destination) -GPWRDMGWTS0528(1000VO10000M10051617)FROM DAVIES STREET TAXI RANK, LOAD, PROCEED INTO ALLEN STREET, TURN RIGHT INTO BOTHA STREET, TURN LEFT INTO LIBANON GOLD MINE PRIVATE ROAD, THEN TURN RIGHT INTO N12 (JOHANNESBURG-POTCHEFSTROOM ROAD), THEN TURN RIGHT INTO R501, PROCEED PASS COROBRICK, DROP OFF, PROCEED TO EAST-DRIEFONTEIN ROAD, DROP OFF, PROCEED TO WEST-DRIEFONTEIN ROAD, DROP OFF, PROCEED TO FOUR WAY STOP, TURN INTO AGNEW STREET, PROCEED OVER RAILWAY LINE INTO AGATE STREET, PROCEED PASS ANNAN ROAD, THEN TURN INTO ONYX AVENUE, THEN TURN LEFT INTO CARLETONVILLE TAXI RANK, DROP OFF AND LOAD. AND BACK SAME ROUTE.
- 7.1.1.3 BEKKERSDAL MAIN TAXI RANK KHOMO-EA-HLABA (Origin), LIBANON MINE TAXI RANK (Destination) -GPWRDMGWTS0513(1001H51001GZ00050376)FROM BEKEKRSDAL MAIN RANK, LOAD, TURN LEFT INTO KHOMO-EA-HLABA STREET, PROCEED TO R28 ROAD,TURN LEFT INTO R28, TURN RIGHT INTO VANDERBIJL STREET, TURN LEFT AND PROCEED OVER THE RAIL-WAY CROSSING,THEN TURN RIGHT AND LEFT THEN PROCEED STRAIGHT AND TURN RIGHT INTO BRIDGES STREET, PROCEED STRAIGHT TO LIBANON MINE TAXI RANK, DROP OFF AND LOAD

RETURN USING SAME ROUTE BACK TO BEKKERSDAL

- 7.1.1.3 BEKKERSDAL MAIN TAXI RANK KHOMO-EA-HLABA (Origin), POORTJIE MAIN TAXI RANK (Destination) -GWRDMGWTS0539(1001H51001H000050377)FROM BEKKERSDAL KHOMO-EA-HLABA TAXI RANK, LOAD, TURN LEFT INTO KHOMO-EA-HLABA STREET, PROCEED AND TURN LEFT INTO R28, PROCEED PASS FOURWAY STOP (JHB-POTCH), PROCEED ON R28 AND ENTER POORTJIE MAIN TAXI RANK, DROP OFF AND LOAD AND BACK USING SAME ROUTE TO BEKKERSDAL VIA WESTONARIA
- 7.1.1.3 BEKKERSDAL MAIN TAXI RANK KHOMO-EA-HLABA (Origin), KLOOF MINE TAXI RANK (Destination) -GPWRDMGWTS0519(1001H51001GX00050378)FROM BEKKERSDAL MAIN RANK INTO KHOMO-EA-HLABA STREET, LOAD, TURN LEFT INTO R28, PROCEED PAST SIMUNYE SETTLEMENT INTO FOURWAY STOP, THEN TURN RIGHT INTO N12, PROCEED TILL PROTEA, DROP OFF AND LOAD ALONG THE ROAD, PROCEED TILL LIBANON PRIVATE ROAD, DROP OFF AND PICK UP ALONG THE ROAD, PROCEED AND TURN LEFT INTO GLENHARVIE PRIVATE ROAD, PROCEED AND TURN LEFT INTO BARNSKLOOF DRIVE, DROP OFF AND PICK UP NEXT TO TOTAL GARAGE, PROCEED AND DROP OFF ALONG THE ROAD TILL STOP SIGN, THEN TURN LEFT INTO WATERSKLOOF STREET, PROCEED PASSING FOUR-WAY STOP, TURN RIGHT INTO BLOMSKLOOF STREET, DROP OFF AND PICK UP AT SPAR, PROCEED AND TURN RIGHT INTO DEVILLIERS KLOOF STREET, DROP OFF AND PICK UP AT SPAR, PROCEED AND TURN RIGHT INTO DEVILLIERS KLOOF STREET, DROP OFF AND PICK UP TILL T-JUNCTION, TURN LEFT INTO PROTEA STREET, PROCEED AND DROP OFF/PICK UP TILL PINE STREET AND RETURN THE SAME ROUTE, TURN LEFT INTO GLENHARVIE/KLOOF PRIVATE ROAD, PROCEED PASS KLOOF MINE OFFICES, DROP OFF AND PICK UP ALONG THE ROAD, PROCEED TO THREE WAY STOP AND TURN LEFT INTO KLOOF MINE TAXI RANK, DROP OFF AND LOAD AND BACK THE SAME ROUTE.

1) AOGPGP0110095 2) H HAUSIKU 5702025982089 4	3) 932 SPOOKTOWN, BEKKERSDAL, WESTONARIA, 1780 GREATER WESTONARIA TRANSPORT SERVICES
4) not available New OL	5) 1 x 13 (Seating)
6)	Gazette Number: WR30 (18 Apr 2012)

- 7.1.) Proposed List of Routes
- 7.1.1.) Minibus taxi-type service
- 7.1.1.1. BEKKERSDAL MAIN TAXI RANK KHOMO-EA-HLABA (Origin), KLOOF MINE TAXI RANK (Destination) -GPWRDMGWTS0519(1001H51001GX00050378)FROM BEKKERSDAL MAIN RANK INTO KHOMO-EA-HLABA STREET, LOAD, TURN LEFT INTO R28, PROCEED PAST SIMUNYE SETTLEMENT INTO FOURWAY STOP, THEN TURN RIGHT INTO N12, PROCEED TILL PROTEA, DROP OFF AND LOAD ALONG THE ROAD, PROCEED TILL LIBANON PRIVATE ROAD, DROP OFF AND PICK UP ALONG THE ROAD, PROCEED AND TURN LEFT INTO GLENHARVIE PRIVATE ROAD, PROCEED AND TURN LEFT INTO BARNSKLOOF DRIVE, DROP OFF AND PICK UP NEXT TO TOTAL GARAGE, PROCEED AND DROP OFF ALONG THE ROAD TILL STOP SIGN, THEN TURN LEFT INTO WATERSKLOOF STREET, PROCEED PASSING FOUR-WAY STOP, TURN RIGHT INTO BLOMSKLOOF STREET, DROP OFF AND PICK UP AT SPAR, PROCEED AND TURN RIGHT INTO DEVILLIERS KLOOF STREET, DROP OFF AND PICK UP AT SPAR, PROCEED AND TURN RIGHT INTO DEVILLIERS KLOOF STREET, DROP OFF AND PICK UP TILL T-JUNCTION, TURN LEFT INTO PROTEA STREET, PROCEED AND DROP OFF/PICK UP TILL PINE STREET AND RETURN THE SAME ROUTE, TURN LEFT INTO GLENHARVIE/KLOOF PRIVATE ROAD, PROCEED PASS KLOOF MINE OFFICES, DROP OFF AND PICK UP ALONG THE ROAD, PROCEED TO THREE

WAY STOP AND TURN LEFT INTO KLOOF MINE TAXI RANK, DROP OFF AND LOAD AND BACK THE SAME ROUTE.

- 7.1.1.2. BEKKERSDAL MAIN TAXI RANK KHOMO-EA-HLABA (Origin), ELISBURG MINE TAXI RANK (Destination) -GPWRDMGWTS0518(1000141001GW00050379)FROM BEKKERSDAL MAIN RANK INTO KHOMO-EA-HLABA STREET, LOAD; PROCEED TO R28 ROAD, TURN LEFT INTO R28, THEN PROCEED STRAIGHT AND CROSS THE FOUR WAY STOP, DROP OFF AND PICK UP, THEN TURN RIGHT INTO A ROAD WHICH PASSES HILLSHAVEN, THEN TURN LEFT INTO A ROAD LEADING TOWARD THE MINE AND TURN LEFT INTO A PRIVATE MINE ROAD LEADING TO ELISBURG MINE RANK AND RETURN THE SAME ROUTE
- 7.1.1.3. BEKKERSDAL MAIN TAXI RANK KHOMO-EA-HLABA (Origin), POORTJIE MAIN TAXI RANK (Destination) -GWRDMGWTS0539(1001H51001H000050377)FROM BEKKERSDAL KHOMO-EA-HLABA TAXI RANK, LOAD, TURN LEFT INTO KHOMO-EA-HLABA STREET, PROCEED AND TURN LEFT INTO R28, PROCEED PASS FOURWAY STOP (JHB-POTCH), PROCEED ON R28 AND ENTER POORTJIE MAIN TAXI RANK, DROP OFF AND LOAD AND BACK USING SAME ROUTE TO BEKKERSDAL VIA WESTONARIA
- 7.1.1.4. BEKKERSDAL MAIN TAXI RANK KHOMO-EA-HLABA (Origin), LIBANON MINE TAXI RANK (Destination) -GPWRDMGWTS0513(1001H51001GZ00050376)FROM BEKEKRSDAL MAIN RANK, LOAD, TURN LEFT INTO KHOMO-EA-HLABA STREET, PROCEED TO R28 ROAD,TURN LEFT INTO R28, TURN RIGHT INTO VANDERBIJL STREET, TURN LEFT AND PROCEED OVER THE RAIL-WAY CROSSING,THEN TURN RIGHT AND LEFT THEN PROCEED STRAIGHT AND TURN RIGHT INTO BRIDGES STREET, PROCEED STRAIGHT TO LIBANON MINE TAXI RANK, DROP OFF AND LOAD RETURN USING SAME ROUTE BACK TO BEKKERSDAL
- 7.1.1.5. WESTONARIA MAIN TAXI RANK (DAVIES STREET) (Origin), CARLETONVILLE MAIN TAXI RANK (Destination) -GPWRDMGWTS0528(1000VO10000M10051617)FROM DAVIES STREET TAXI RANK, LOAD, PROCEED INTO ALLEN STREET, TURN RIGHT INTO BOTHA STREET, TURN LEFT INTO LIBANON GOLD MINE PRIVATE ROAD, THEN TURN RIGHT INTO N12 (JOHANNESBURG-POTCHEFSTROOM ROAD), THEN TURN RIGHT INTO R501, PROCEED PASS COROBRICK, DROP OFF, PROCEED TO EAST-DRIEFONTEIN ROAD, DROP OFF, PROCEED TO WEST-DRIEFONTEIN ROAD, DROP OFF, PROCEED TO FOUR WAY STOP, TURN INTO AGNEW STREET, PROCEED OVER RAILWAY LINE INTO AGATE STREET,PROCEED PASS ANNAN ROAD, THEN TURN INTO ONYX AVENUE, THEN TURN LEFT INTO CARLETONVILLE TAXI RANK, DROP OFF AND LOAD. AND BACK SAME ROUTE.
- 7.1.1.6. BEKKERSDAL MAIN TAXI RANK KHOMO-EA-HLABA (Origin), LEEUDOORN MINE TAXI RANK (Destination) -GPWRDMGWTS0511(1001H51001GY00051613)FROM BEKKERSDAL MAIN TAXI RANK, LOAD, TURN RIGHT INTO KHOMO-EA-HLABA STREET, PROCEED TO R28 ROAD, TURN LEFT INTO R28, THEN TURN RIGHT INTO N12, LEADING TO POTCHEFSTROOM, THEN TURN LEFT INTO A PRIVATE ROAD, DROP OFF AND LOAD, PROCEED PASS GLENHARVIE, THEN TURN RIGHT INTO A PRIVATE ROAD LEADING TO LEEUDORN MINE TAXI RANK DROP OFF AND LOAD AND RETURN THE SAME ROUTE.
- 7.1.1.7. WESTONARIA MAIN TAXI RANK (DAVIES STREET) (Origin), LIBANON MINE TAXI RANK (Destination) -GPWRDMGWTS0514(1000VO1001GZ00051614)FROM WESTONARIA DAVIES STREET TAXI RANK, LOAD, TURN LEFT INTO PRESIDENT STYN STREET, TURN RIGHT INTO BOTHA STREET WHICH JOINS BRIDGES STREET, THEN PROCEED STRAIGHT TO LIBANON MINE TAXI RANK. DROP OFF AND LOAD. AND RETURN THE SAME ROUTE
- 7.1.1.8. WESTONARIA MAIN TAXI RANK (DAVIES STREET) (Origin), RANDFONTEIN STATION MAIN TAXI RANK (Destination) - GPWRDMGWTS0526(1001GT1001G110050407)FROM FORBES STREET TAXI RANK, LOAD, PROCEED INTO FORBES STREET, PROCEED INTO BOTHA STREET, PROCEED UP TO EDWARDS STREET, TURN RIGHT INTO R28, PROCEED TO PEZVALLEY ROAD, DROP OFF, PROCEED TO SEGAETSHO ROAD DROP OFF, PROCEED TO NGQONYELA STREET, DROP OFF, PROCEED TO FOUR-WAY STOP, DROP OFF, PROCEED TO MAIN REEF ROAD IN RANDFONTEIN, TURN LEFT INTO TWEEDE STREET, TURN RIGHT INTO VILLAGE STREET, DROP OFF, PROCEED TO SUTHERLAND STREET, TURN LEFT INTO RANDFONTEIN STATION TAXI RANK, DROP OFF AND LOAD AND RETURN THE SAME ROUTE.
- 7.1.1.9. WESTONARIA MAIN TAXI RANK (DAVIES STREET) (Origin), KLOOF MINE TAXI RANK (Destination) -GPWRDMGWTS0510(1000VO1001GX00050404)FROM WESTONARIA DAVIES STREET TAXI RANK, LOAD, TURN LEFT INTO PRESIDENT STYN STREET, TURN RIGHT INTO VAN RIEBEECK STREET, TURN RIGHT INTO JAN BLIGNAUT STREET, THEN TURN RIGHT INTO N12 LEADING TO POTCHEFSTROOM, THEN TURN LEFT INTO A PRIVATE ROAD, DROP OFF AND PICK UP, TURN LEFT INTO BURNSKLOOF DRIVE, DROP OFF NEXT TO TOTAL GARAGE, PROCEED AND TURN LEFT INTO WATERKLOOF STREET, PROCEED PASS FOURWAY STOP, TURN RIGHT INTO BLOMSKLOOF DRIVE, PROCEED AND DROP OFF AND PICK UP AT SPAR, PROCEED AND TURN RIGHT INTO DE VILLIERSKLOOF STREET, DROP OFF, PROCEED AND TURN LEFT INTO PROTEA AVENUE, 6

DROP OFF, TURN BACK AT PINE STREET AND RETURN ALONG PROTEA AVENUE, TURN LEFT INTO GLENHARVIE ROAD, PROCEED PASS KLOOF MINE MAIN OFFICES, PROCEED AND TURN LEFT NEXT TO THE KLOOF OLD POST OFFICES, PROCEED AND TURN RIGHT INTO THE MINE MAIN GATE, PROCEED INTO THE MINE TAXI RANK, DROP OFF AND LOAD.RETURN THE SAME ROUTE

- 7.1.1.1 WESTONARIA MAIN TAXI RANK (EDWARD STREET) (Origin), COOKE 3 MINE TAXI RANK (Destination) -GPWRDMGWTS0527(1001GU1001HB10050405)FROM WESTONARIA EDWARD STREET MAIN TAXI RANK, LOAD, TURN RIGHT FORBES STREET, PROCEED AND TURN LEFT INTO VAN REEBIEK STREET, TURN LEFT INTO NEPTUNUS STREET, TURN RIGHT INTO R28, TURN LEFT INTO N12, PROCEED PASS SIMUNYE EXT 4, TURN LEFT INTO COOK SECTION PRIVATE RD, PROCEED ACROSS RAILWAY LINE, PROCEED AND ENTER COOK 3 MINE TAXI RANK, DROP OFF AND LOAD. RETURN THE SAME ROUTE
- 7.1.1.1 WESTONARIA MAIN TAXI RANK (DAVIES STREET) (Origin), VENTERSPOST AND TOWNSHIP PICK UP POINT NEXT TO POST OFFICE (Destination) - GPWRDMGWTS0520(1001GU1001H100050406)FROM WESTONARIA FORBES RANK, LOAD, TURN LEFT INTO FORBES STREET, THEN LEFT INTO CONDRINGTON STREET, THEN RIGHT OVER THE RAILWAY CROSSING, PROCEED AND TURN LEFT INTO VANDERBIJL STREET, PROCEED STRAIGHT TO VENTERPOST MINE, DROP OFF AND LOAD, THEN PROCEED TO VENTERPOST TOWNSHIP, DROP OFF AND LOAD. AND RETURN THE SAME ROUTE.
- 7.1.1.1 WESTONARIA MAIN TAXI RANK (DAVIES STREET) (Origin), LENASIA & BARA STATION MAIN TAXI RANK (TRADE ROUTE MALL) (Destination) - GPWRDMGWTS0522(1000VO1001H300050403)FROM WESTONARIA DAVIES STREET RANK, LOAD, PROCEED INTO PRESIDENT STREET, PROCEED INTO VAN RIEBEECK STREET, PROCEED INTO NEPUTUNUS STREET, TURN RIGHT INTO R28, THEN LEFT INTO N12, PROCEED TO ZUURBEKOM GARAGE, DROP OFF AND LOAD, PROCEED INTO R558, LEADING TO LENASIA, PROCEED OVER THE RAILWAY CROSSING, PROCEED TO TRADE ROUTE MALL MAIN RANK, DROP OFF BACK, RETURN BACK TO N12 LEADING TO JOHANNESBURG, THEN TURN LEFT INTO OLD POTCHEFSTROOM ROAD, PROCEED TO PROTEA GARDEN MALL, DROP OFF, PROCEED TO MOROKA POLICE STATION, DROP OFF ALONG THE ROAD, PROCEED TO PIMVILLE, DROP OFF ALONG THE ROAD , PROCEED TO BARAGWANATH TAXI RANK, DROP OFF AND LOAD.

AND RETURN THE SAME ROUTE

- 7.1.1.1 WESTONARIA MAIN TAXI RANK (DAVIES STREET) (Origin), POORTJIE MAIN TAXI RANK (Destination) -GPWRDMGWTS0515(1000VO1001H000050400)FROM WESTONARIA DAVIES STREET RANK, LOAD, PROCEED INTO PRESIDENT STREET, PROCEED INTO NEPTUNUS STREET, THEN TURN RIGHT INTO R28, PROCEED PASS FOUR WAY STOP, ALONG R28 DROP OFF, PROCEED TO ENGEN GARAGE DROP OFF AND PICK UP, PROCEED TO JACHFONTEIN, DROP OFF AND PICK UP, PROCEED AND TURN LEFT INTO A ROAD LEADING TO POORTJIE MAIN RANK, DROP OFF AND LOAD AND RETURN THE SAME ROUTE
- 7.1.1.1 BEKKERSDAL MAIN TAXI RANK KHOMO-EA-HLABA (Origin), WESTERN AREAS MINE MAIN TAXI RANK (Destination) - GPWRDMGWTS0538(1000VO1001GV00050401)FROM BEKKERSDAL MAIN TAXI RANK, LOAD, TURN LEFT INTO KHOMO-EA-HLABA STREET, TURN LEFT INTO R28, PROCEED PAST SIMUNYE SETTLEMENT, TURN LEFT INTO N12, THEN TURN RIGHT INTO PRIVATE ROAD LEADING TO WESTERN AREAS MINE TAXI RANK, DROP OFF AND LOAD. AND RETURN THE SAME ROUTE
- 7.1.1.1 WESTONARIA MAIN TAXI RANK (DAVIES STREET) (Origin), ELISBURG MINE TAXI RANK (Destination) -GPWRDMGWTS0509(1000VO1001GW00050402)FROM WESTONARIA DAVIES STREET RANK, LOAD, PROCEED INTO PRESIDENT STREET, PROCEED INTO VAN RIEBEECK STREET, PROCEED INTO NEPTUNUS STREET, THEN TURN RIGHT INTO R28, PROCEED PASS FOUR WAY STOP, DROP OFF AND PICK UP ALONG R28, PROCEED INTO R28 ROAD LEADING TO VEREENIGING, THEN TURN RIGHT INTO A PRIVATE ROAD PASSING HILLSHAVEN, DROP OFF AND PICK UP, THEN PROCEED INTO D1520 ROAD, TURN LEFT INTO A PRIVATE ROAD LEADING TO ELISBURG MINE TAXI RANK. DROP OFF AND LOAD AND RETURN THE SAME ROUTE.
- 7.1.1.1 WESTONARIA MAIN TAXI RANK (DAVIES STREET) (Origin), LEEUDOORN MINE TAXI RANK (Destination) -GPWRDMGWTS0512(1000VO1001GY00050399)FROM WESTONARIA DAVIES STREET MAIN RANK, LOAD, TURN LEFT INTO PRESIDENT STEIN STREET, PROCEED AND TURN RIGHT INTO VAN BIEBEEK STREET, TURN RIGHT INTO JAN BLIGNAUT ROAD, PROCEED AND JOIN N12 LEADING TO POTCEFSTROOM, THEN TURN LEFT INTO A PRIVATE ROAD, DROP OFF AND LOAD, PROCEED PASS GLENHARVIE, THEN TURN RIGHT INTO A PRIVATE ROAD LEADING TO LEEUDORN MINE TAXI RANK, DROP OFF AND LOAD AND RETURN THE SAME ROUTE

- 7.1.1.1 BEKKERSDAL MAIN TAXI RANK KHOMO-EA-HLABA (Origin), RANDFONTEIN STATION MAIN TAXI RANK (Destination) - GPWRDMGWTS0525(1000141001G110050398)FROM KHOMO-EA-HLABA STREET, LOAD, TURN RIGHT INTO R28 TO RANDFONTEIN, PROCEED TO PELZVALLEY ROAD, DROP OFF AND PICK UP ALONG THE ROAD, PROCEED TO SEGAETSHO ROAD, DROP OFF AND PICK UP, PROCEED TO NGQONYELA STREET, DROP OFF AND PICK UP, PROCEED TO FOUR WAY STOP, DROP OFF, PROCEED TO RANDFONTEIN MAIN REEF ROAD, TURN LEFT INTO TWEEDE STREET, AND TURN RIGHT INTO VILLAGE STREET, DROP OFF, PROCEED TO SUTHERLAND STREET, TURN LEFT AND ENTER RANDFONTEIN STATION MAIN TAXI RANK, DROP OFF AND LOAD AND RETURN SAME ROUTE.
- 7.1.1.1 WESTONARIA MAIN TAXI RANK (FORGES STREET) (Origin), RANDFONTEIN STATION MAIN TAXI RANK (Destination) - GPWRDMGWTS0501(1001GT1001G110050397)FROM WESTONARIA FORBES STREET MAIN TAXI RANK, LOAD, PROCEED INTO FORBES STREET, PROCEED INTO BOTHA STREET, PROCEED TO EDWARD STREET, PROCEED INTO R28, DROP-OFF AND LOAD NEXT TO SEGAETSHO ROAD, PROCEED TO NGQONYELA STREET, DROP -OFF AND PICK UP, PROCEED TO FOUR WAYS STOP, DROP OFF, PROCEED TO RANDFONTEIN MAIN REEF ROAD AND THEN TURN LEFT INTO TWEEDE STREET, TURN RIGHT INTO VILLAGE STREET, DROP OFF, PROCEED TO SUTHERLAND STREET, TURN RIGHT INTO RANDFONTEIN STATION MAIN TAXI RANK, DROP OFF AND LOAD. RETURN THE SAME ROUTE
- 7.1.1.1 BEKKERSDAL MAIN TAXI RANK KHOMO-EA-HLABA (Origin), JOHANNESBURG WANDERES MAIN RANK (Destination) - GPWRDMGWTS0524(1000141001H600050394)FROM BEKKERSDAL TAXI RANK, LOAD, PROCEED INTO KHOMO-EA-HLABA STREET, PROCEED PASS BEKKERSDAL WEST CLINIC UNTIL STOP SIGN, TURN RIGHT INTO R28. AT THE FOUR-WAY STOP, TURN LEFT INTO N12, PROCEED PASS ZUURBEKOM GARAGE, DROP OFF AND PICK UP, PROCEED TO LENZ N12 ROBOT, DROP OFF ALONG THE ROAD, PROCEED PASS THE SOWETO TURN-OFF, PROCEED ON N12, TURN LEFT INTO M2 EAST AND THEN TURN INTO RISSIK STREET. TURN RIGHT INTO BREE STREET AND THEN TURN LEFT INTO WANDERERS STREET, PROCEED AND ENTER WANDERES TAXI RANK. DROP OFF AND LOAD AND BACK THE SAME ROUTE.
- 7.1.1.2 BEKKERSDAL MAIN TAXI RANK KHOMO-EA-HLABA (Origin), MACHAENENG TAXI RANK (Destination) -GPWRDMGWTS0547(1000141001H800050395)FROM BEKKERSDAL TAXI RANK, LOAD, TURN LEFT INTO KHOMO-EA-HLABA STREET, PROCEED AND TURN LEFT INTO R28 TO VEREENIGING, PROCEED AND PASS THE JHB-POTCH FOUR-WAY STOP. PROCEED ON R28 AND TURN LEFT INTO GOLDEN HIGHWAY, AND TURN RIGHT INTO EVATON. COLLECT HAWKERS FROM THE FOLLOWING ADDRESS – 293 AVENDAL RD, 276 BATES ROAD, 293 WEST ROAD, 380 AVONDAL ROAD, 277 AVONDAL RD BACK THE SAME ROUTE
- 7.1.1.2 BEKKERSDAL MAIN TAXI RANK KHOMO-EA-HLABA (Origin), CARLETONVILLE MAIN TAXI RANK (Destination) -GPWRDMGWTS0529(10001410000M10050393)FROM BEKKERSDAL TAXI RANK ON KHOMO-EA-HLABA STREET, LOAD, TURN LEFT INTO R28, PROCEED PAST SIMUNYE SETTLEMENT UNTIL FOURWAY STOP (JOHANNESBURG-POTCHEFSTROOM). TURN RIGHT INTO N12 WEST, PROCEED AND TURN RIGHT INTO R501, PROCEED TO COROBRICK, DROP OFF, PROCEED TO EAST-DRIEFONTEIN ROAD, DROP OFF, PROCEED TO WEST-DRIEFONTEIN ROAD, DROP OFF, PROCEED TO FOURWAY STOP, TURN RIGHT INTO AGNEW ROAD, PROCEED OVER RAILWAY LINE INTO AGATE STREET, PROCEED PASS ANNAN ROAD, THEN TURN INTO ONXY AVENUE, AND THEN TURN LEFT INTO CARLETONVILLE TAXI RANK, DROP OFF AND LOAD AND BACK THE SAME ROUTE
- 7.1.1.2 BEKKERSDAL MAIN TAXI RANK KHOMO-EA-HLABA (Origin), WESTERN AREAS MINE MAIN TAXI RANK (Destination) - GPWRDMGWTS0517(1000141001GV00050391)FROM BEKKERSDAL MAIN RANK KHOMO-EA-HLABA STREET, LOAD,TURN LEFT INTO R28 PROCEED, PROCEED PAST SIMUNYE SETTLEMENT, PROCEED TO FOUR WAY STOP, DROP OFF AND LOAD THEN TURN LEFT INTO N12, THEN TURN RIGHT INTO A PRIVATE ROAD LEADING STRAIGHT TO WESTERN AREAS MINE TAXI RANK, DROP OFF AND LOAD AND RETURN THE SAME ROUTE
- 7.1.1.2 BEKKERSDAL MAIN TAXI RANK KHOMO-EA-HLABA (Origin), WESTONARIA MAIN TAXI RANK (EDWARD STREET) (Destination) - GPWRDMGWTS0505(1000141001GU00050392)FROM BEKKERSDAL MAIN TAXI RANK, LOAD, TURN RIGHT INTO KHOMO-EA-HLABA STREET, PROCEED AND TURN LEFT INTO R28, PROCEED AND TURN RIGHT INTO VAN DER BEIJL STREET. DROP OFF AND PICK UP, PROCEED TO GRINAKER, DROP OFF AND PICK UP, THEN TURN LEFT TO RAILWAY CROSSING, THEN TURN RIGHT INTO INDUSTRIAL AREA INTO DARFCALL STREET, PROCEED AND TURN LEFT INTO EDWARD AVENUE, PROCEED AND TURN RIGHT INTO THE WESTONARIA EDWARD STREET TAXI RANK. DROP OFF AND LOAD.

RETURN THE SAM EROUTE

ALTERNATIVELY: FROM R28, DROP OFF AT REAKAGA ROAD, PROCEED AND TURN BACK INTO EDWARD STREET, PROCEED ON EDWARD AND DROP OFF ALONG THE ROAD, PROCEED UNTIL YOU EBTER THE WESTONARION EDWARD STREET TAXI RANK

RETURN: TURN RIGHT INTO FORBES STREET, TURN LEFT INTO BOTHA STREET, TURN RIGHT INTO EDWARD STREET, AND PROCEED THROUGH THE SAME ROUTE TO BEKKERSDAL MAIN TAXI RANK.

- 7.1.1.2 BEKKERSDAL MAIN TAXI RANK KHOMO-EA-HLABA (Origin), LENASIA & BARA MAIN TAXI RANK (STATRADE ROUTE MALL) (Destination) - GPWRDMGWTS0521(1000141001H200050390)FROM BEKKERSDAL MAIN RANK, RIGHT INTO KHOMO-EA-HLABA STREET, LOAD, THEN TURN LEFT INTO R28, THEN TURN LEFT INTO N12 LEADING TO JOHANNESBURG, THEN TURN RIGHT INTO R558 LEADING TO LENASIA, THEN TURN LEFT AND PROCEED OVER THE RAILWAY CROSSING, PROCEED TO MAIN RANK TRADE ROUTE MALL, DROP OFF, THEN BACK TO N12 LEADING TO JOHANNESBURG, THEN TURN LEFT INTO OLD POTCHEFSTROOM ROAD, STRAIGHT, PASS PROTEA GARDENS MALL, DROP OFF, PROCEED TO MOROKA POLICE STATION, DROP OFF ALONG THE ROAD, PROCEED TO PIMVILLE, DROP OFF, PROCEED TO BARAGWANATH TAXI RANK, DROP OFF AND LOAD AND RETURN THE SAME ROUTE.
- 7.1.1.2 BEKKERSDAL MAIN TAXI RANK KHOMO-EA-HLABA (Origin), LERATON HOSPITAL TAXI RANK (Destination) -GPWRDMGWTS0531(1000141001H910050388)FROM BEKKERSDAL MAIN RANK, LOAD, TURN LEFT INTO KHOMO-EA-HLABA STREET, TURN LEFT INTO PANYA-PANYA STREET, PROCEED TO THE NORTH WEST EXIT, TURN RIGHT INTO THE ROAD BETWEEN R28 & R558, THEN STRAIGHT AND TURN LEFT INTO R559. THEN STRAIGHT AND PASS A FOURWAY STOP, AND LEFT INTO LERATONG HOSPITAL MAIN TAXI RANK, DROP OFF AND LOAD. AND RETURN SAME ROUTE
- 7.1.1.2 BEKKERSDAL MAIN TAXI RANK KHOMO-EA-HLABA (Origin), COOKE 1, 2,3 & DOORNKOP MINE TAXI RANK (Destination) - GPWRDMGWTS0530(1000141001HA10050389)FROM BEKKERSDAL MAIN RANK, LOAD, TURN LEFT INTO KHOMO-EA-HLABA STREET, TURN LEFT INTO PANYA-PANYA STREET, THEN PROCEED TOWARDS THE NORTH-WEST, EXIT INTO THE ROAD BETWEEN R28 & R559, THEN TURN RIGHT INTO COOKE 2 MINE RANK, DROP OFF AND LOAD, PROCEED TO COOKE 3 MINE RANK, DROP OFF AND LOAD,PROCEED TO COOKE 1 MINE RANK, DROP OFF AND LOAD,RETURN BACK TO R559, PROCEED AND TURN LEFT INTO R558, PROCEED AND RETURN THE SAME ROUTE TO BEKKERSDAL
- 7.1.1.2 BEKKERSDAL MAIN TAXI RANK KHOMO-EA-HLABA (Origin), VENTERSPOST AND TOWNSHIP PICK UP POINT NEXT TO POST OFFICE (Destination) - GPWRDMGWTS0532(1000141001H100050387)FROM BEKKERSDAL MAIN RANK, LOAD, TURN LEFT INTO KHOMO-EA-HLABA STREET, PROCEED STRAIGHT AND PASS THE R28, TURN RIGHT INTO A ROAD LEADING TO VENTERSPOST, PROCEED AND DROP OFF AT STOP SIGN, TURN RIGHT INTO VENTERSPOST PRIVATE ROAD, PROCEED AND ENTER VENTERSPOST TOWNSHIP TEMPORARY TAXI RANK NEXT TO POST OFFICE, DROP OFF AND LOAD. RETURN BACK THE SAME ROUTE
- 7.1.1.2 BEKKERSDAL MAIN TAXI RANK KHOMO-EA-HLABA (Origin), ELISBURG MINE TAXI RANK (Destination) -GPWRDMGWTS0537(1000141001GW00050386)FROM BEKKERSDAL MAIN RANK, LOAD, TURN LEFT INTO KHOMO-EA-HLABA STREET, PROCEED AND TURN LEFT INTO R28,TURN RIGHT INTO N12, PROCEED STRAIGHT UNTIL TURNING RIGHT INTO ROAD PASSING HILLSHAVEN, TURN LEFT INTO ROAD LEADING TO ELISBURG MINE TAXI RANK, DROP OFF AND LOAD AND RETURN BACK TO BEKKERSDAL PASS WESTONARIA
- 7.1.1.2 BEKKERSDAL MAIN TAXI RANK KHOMO-EA-HLABA (Origin), LIBANON MINE TAXI RANK (Destination) -GPWRDMGWTS0534(1000141001GZ00050383)FROM BEKEKRSDAL MAIN RANK, LOAD, TURN LEFT INTO KHOMO-EA-HLABA STREET, PROCEED AND TURN LEFT INTO R28, TURN RIGHT INTO VANDERBIJL STREET, TURN LEFT AND PROCEED OVER RAILWAY LINE, TURN RIGHT INTO BRIDGES STREET, THEN PROCEED STRAIGHT TO LIBANON MINE TAXI RANK, DROP OFF AND LOAD RETURN USING SAME ROUTE BACK TO BEKKERSDAL
- 7.1.1.3 BEKKERSDAL MAIN TAXI RANK KHOMO-EA-HLABA (Origin), KLOOF MINE TAXI RANK (Destination) -GWRDMGWTS0536(1000141001GX00050384)FROM BEKKERSDAL MAIN RANK, LOAD, TURN LEFT INTO KHOMO-EA-HLABA STREET, PROCEED AND TURN LEFT INTO R28, TURN RIGHT INTO N12, THEN TURN LEFT INTO ROAD PASSING GLENHARVIE, THEN TURN LEFT INTO PRIVATE ROAD LEADING STRAIGHT TO KLOOF MINE TAXI RANK, DROP OFF AND LOAD AND RETURN BACK SAME ROUTE
- 7.1.1.3 BEKKERSDAL MAIN TAXI RANK KHOMO-EA-HLABA (Origin), CARLETONVILLE MAIN TAXI RANK (Destination) -GPWRDMGWTS0535(10001410000M10050385)FROM BEKKERSDAL MAIN RANK, LOAD, TURN LEFT INTO KHOMO-EA-HLABA STREET, PROCEED AND TURN LEFT INTO R28, PROCEED TILL FOUR-WAY STOP (JHB-POTCH), TURN RIGHT INTO N12 WEST, PROCEED AND TURN RIGHT INTO R501, PROCEED UNTIL FOUR-WAY STOP, TURN RIGHT INTO ADNEW STREET, PROCEED OVER RAILWAY LINE INTO AGATE STREET, PROCEED ACROSS ANNAN ROAD, PROCEED INTO ONXY AVENUE, THEN TURN LEFT INTO CARLETONVILLE TAXI RANK, DROP OFF AND LOAD

AND BACK THE SAME ROUTE

- 7.1.1.3 BEKKERSDAL MAIN TAXI RANK KHOMO-EA-HLABA (Origin), LEEUDOORN MINE TAXI RANK (Destination) -GPWRDMGWTS0533(1000141001GY00050382)FROM BEKKERSDAL MAIN RANK, LOAD, TURN LEFT INTO KHOMO-EA-HLABA STREET, PROCEED AND TURN LEFT INTO R28, THEN TURN RIGHT INTO N12, TURN LEFT INTO PRIVATE ROAD PASSING GLENHARVIE, THEN TURN RIGHT INTO LEEUDORN MINE TAXI RANK, DROP OFF AND LOAD. AND RETURN SAME ROUTE
- 7.1.1.3 WESTONARIA MAIN TAXI RANK (DAVIES STREET) (Origin), WESTERN AREAS MINE MAIN TAXI RANK (Destination) - GPWRDMGWTS0508(1000141001GV00050381)FROM WESTONARIA DAVIES STREET RANK, LOAD, PROCEED INTO PRESIDENT STREET, PROCEED INTO VAN RIEBECK STREET, PROCEED INTO NEPTUNUS STREET, THEN TURN RIGHT INTO R28, PROCEED AND TURN LEFT INTO N12, THEN TURN RIGHT INTO A PRIVATE ROAD LEADING STRAIGHT TO WESTERN AREAS MINE TAXI RANK, DROP OFF AND LOAD AND RETURN THE SAME ROUTE.
- 7.1.1.3 BEKKERSDAL MAIN TAXI RANK KHOMO-EA-HLABA (Origin), POORTJIE MAIN TAXI RANK (Destination) -GPWRDMGWTS0516(1000141001H000050380)FROM BEKKERSDAL MAIN RANK KHOMO-EA-HLABA STREET, LOAD, TURN LEFT INTO R28, PROCEED PAST SIMUNYE SETTLEMENT, PROCEED PASS FOUR WAY STOP, PROCEED ALONG R28 TO ENGEN GARAGE, DROP OFF AND PICK UP, THEN PROCEED STRAIGHT ALONG A ROAD LEADING TO VEREENIGING THEN TURN LEFT INTO A ROAD LEADING TO POORTJIE TAXI RANK, DROP OFF AND LOAD AND RETURN THE SAME ROUTE.

1) AOGPGP0110146 2) SE MACAMO 6301019329081 5	3) 209 THEMBELIHLE STREET, WESTONARIA, WESTONARIA, 1779 GREATER WESTONARIA TRANSPORT SERVICES
4) not available New OL	5) 1 x 14 (Seating)
6)	Gazette Number: WR30 (18 Apr 2012)

- 7.1.) Proposed List of Routes
- 7.1.1.) Minibus taxi-type service
- 7.1.1.1. BEKKERSDAL MAIN TAXI RANK KHOMO-EA-HLABA (Origin), POORTJIE MAIN TAXI RANK (Destination) -GPWRDMGWTS0516(1000141001H000050380)FROM BEKKERSDAL MAIN RANK KHOMO-EA-HLABA STREET, LOAD, TURN LEFT INTO R28, PROCEED PAST SIMUNYE SETTLEMENT, PROCEED PASS FOUR WAY STOP, PROCEED ALONG R28 TO ENGEN GARAGE, DROP OFF AND PICK UP, THEN PROCEED STRAIGHT ALONG A ROAD LEADING TO VEREENIGING THEN TURN LEFT INTO A ROAD LEADING TO POORTJIE TAXI RANK, DROP OFF AND LOAD AND RETURN THE SAME ROUTE.
- 7.1.1.2. WESTONARIA MAIN TAXI RANK (DAVIES STREET) (Origin), WESTERN AREAS MINE MAIN TAXI RANK (Destination) - GPWRDMGWTS0508(1000141001GV00050381)FROM WESTONARIA DAVIES STREET RANK, LOAD, PROCEED INTO PRESIDENT STREET, PROCEED INTO VAN RIEBECK STREET, PROCEED INTO NEPTUNUS STREET, THEN TURN RIGHT INTO R28, PROCEED AND TURN LEFT INTO N12, THEN TURN RIGHT INTO A PRIVATE ROAD LEADING STRAIGHT TO WESTERN AREAS MINE TAXI RANK, DROP OFF AND LOAD AND RETURN THE SAME ROUTE.
- 7.1.1.3. BEKKERSDAL MAIN TAXI RANK KHOMO-EA-HLABA (Origin), KLOOF MINE TAXI RANK (Destination) -GWRDMGWTS0536(1000141001GX00050384)FROM BEKKERSDAL MAIN RANK, LOAD, TURN LEFT INTO KHOMO-EA-HLABA STREET, PROCEED AND TURN LEFT INTO R28, TURN RIGHT INTO N12, THEN TURN LEFT INTO ROAD PASSING GLENHARVIE, THEN TURN LEFT INTO PRIVATE ROAD LEADING STRAIGHT TO KLOOF MINE TAXI RANK, DROP OFF AND LOAD AND RETURN BACK SAME ROUTE
- 7.1.1.4. BEKKERSDAL MAIN TAXI RANK KHOMO-EA-HLABA (Origin), CARLETONVILLE MAIN TAXI RANK (Destination) -GPWRDMGWTS0535(10001410000M10050385)FROM BEKKERSDAL MAIN RANK, LOAD, TURN LEFT INTO KHOMO-EA-HLABA STREET, PROCEED AND TURN LEFT INTO R28, PROCEED TILL FOUR-WAY STOP (JHB-POTCH), TURN RIGHT INTO N12 WEST, PROCEED AND TURN RIGHT INTO R501, PROCEED UNTIL FOUR-WAY STOP, TURN RIGHT INTO ADNEW STREET, PROCEED OVER RAILWAY LINE INTO AGATE STREET, PROCEED ACROSS ANNAN ROAD, PROCEED INTO ONXY AVENUE, THEN TURN LEFT INTO CARLETONVILLE TAXI RANK, DROP OFF AND LOAD AND BACK THE SAME ROUTE
- 7.1.1.5. BEKKERSDAL MAIN TAXI RANK KHOMO-EA-HLABA (Origin), LEEUDOORN MINE TAXI RANK (Destination) -

GPWRDMGWTS0533(1000141001GY00050382)FROM BEKKERSDAL MAIN RANK, LOAD, TURN LEFT INTO KHOMO-EA-HLABA STREET, PROCEED AND TURN LEFT INTO R28, THEN TURN RIGHT INTO N12, TURN LEFT INTO PRIVATE ROAD PASSING GLENHARVIE, THEN TURN RIGHT INTO LEEUDORN MINE TAXI RANK, DROP OFF AND LOAD. AND RETURN SAME ROUTE

7.1.1.6. BEKKERSDAL MAIN TAXI RANK KHOMO-EA-HLABA (Origin), LIBANON MINE TAXI RANK (Destination) -GPWRDMGWTS0534(1000141001GZ00050383)FROM BEKEKRSDAL MAIN RANK, LOAD, TURN LEFT INTO KHOMO-EA-HLABA STREET, PROCEED AND TURN LEFT INTO R28, TURN RIGHT INTO VANDERBIJL STREET, TURN LEFT AND PROCEED OVER RAILWAY LINE, TURN RIGHT INTO BRIDGES STREET, THEN PROCEED STRAIGHT TO LIBANON MINE TAXI RANK, DROP OFF AND LOAD RETURN USING SAME ROUTE BACK TO BEKKERSDAL

- 7.1.1.7. BEKKERSDAL MAIN TAXI RANK KHOMO-EA-HLABA (Origin), ELISBURG MINE TAXI RANK (Destination) -GPWRDMGWTS0537(1000141001GW00050386)FROM BEKKERSDAL MAIN RANK, LOAD, TURN LEFT INTO KHOMO-EA-HLABA STREET, PROCEED AND TURN LEFT INTO R28,TURN RIGHT INTO N12, PROCEED STRAIGHT UNTIL TURNING RIGHT INTO ROAD PASSING HILLSHAVEN, TURN LEFT INTO ROAD LEADING TO ELISBURG MINE TAXI RANK, DROP OFF AND LOAD AND RETURN BACK TO BEKKERSDAL PASS WESTONARIA
- 7.1.1.8. BEKKERSDAL MAIN TAXI RANK KHOMO-EA-HLABA (Origin), VENTERSPOST AND TOWNSHIP PICK UP POINT NEXT TO POST OFFICE (Destination) - GPWRDMGWTS0532(1000141001H100050387)FROM BEKKERSDAL MAIN RANK, LOAD, TURN LEFT INTO KHOMO-EA-HLABA STREET, PROCEED STRAIGHT AND PASS THE R28, TURN RIGHT INTO A ROAD LEADING TO VENTERSPOST, PROCEED AND DROP OFF AT STOP SIGN, TURN RIGHT INTO VENTERSPOST PRIVATE ROAD, PROCEED AND ENTER VENTERSPOST TOWNSHIP TEMPORARY TAXI RANK NEXT TO POST OFFICE, DROP OFF AND LOAD. RETURN BACK THE SAME ROUTE
- 7.1.1.9. BEKKERSDAL MAIN TAXI RANK KHOMO-EA-HLABA (Origin), LERATON HOSPITAL TAXI RANK (Destination) -GPWRDMGWTS0531(1000141001H910050388)FROM BEKKERSDAL MAIN RANK, LOAD, TURN LEFT INTO KHOMO-EA-HLABA STREET, TURN LEFT INTO PANYA-PANYA STREET, PROCEED TO THE NORTH WEST EXIT, TURN RIGHT INTO THE ROAD BETWEEN R28 & R558, THEN STRAIGHT AND TURN LEFT INTO R559. THEN STRAIGHT AND PASS A FOURWAY STOP, AND LEFT INTO LERATONG HOSPITAL MAIN TAXI RANK, DROP OFF AND LOAD. AND RETURN SAME ROUTE
- 7.1.1.1 BEKKERSDAL MAIN TAXI RANK KHOMO-EA-HLABA (Origin), COOKE 1, 2,3 & DOORNKOP MINE TAXI RANK (Destination) - GPWRDMGWTS0530(1000141001HA10050389)FROM BEKKERSDAL MAIN RANK, LOAD, TURN LEFT INTO KHOMO-EA-HLABA STREET, TURN LEFT INTO PANYA-PANYA STREET, THEN PROCEED TOWARDS THE NORTH-WEST, EXIT INTO THE ROAD BETWEEN R28 & R559, THEN TURN RIGHT INTO COOKE 2 MINE RANK, DROP OFF AND LOAD, PROCEED TO COOKE 3 MINE RANK, DROP OFF AND LOAD,PROCEED TO COOKE 1 MINE RANK, DROP OFF AND LOAD, RETURN BACK TO R559, PROCEED AND TURN LEFT INTO R558, PROCEED AND RETURN THE SAME ROUTE TO BEKKERSDAL
- 7.1.1.1 BEKKERSDAL MAIN TAXI RANK KHOMO-EA-HLABA (Origin), LENASIA & BARA MAIN TAXI RANK (STATRADE ROUTE MALL) (Destination) - GPWRDMGWTS0521(1000141001H200050390)FROM BEKKERSDAL MAIN RANK, RIGHT INTO KHOMO-EA-HLABA STREET, LOAD, THEN TURN LEFT INTO R28, THEN TURN LEFT INTO N12 LEADING TO JOHANNESBURG, THEN TURN RIGHT INTO R558 LEADING TO LENASIA, THEN TURN LEFT AND PROCEED OVER THE RAILWAY CROSSING, PROCEED TO MAIN RANK TRADE ROUTE MALL, DROP OFF, THEN BACK TO N12 LEADING TO JOHANNESBURG, THEN TURN LEFT INTO OLD POTCHEFSTROOM ROAD, STRAIGHT, PASS PROTEA GARDENS MALL, DROP OFF, PROCEED TO MOROKA POLICE STATION, DROP OFF ALONG THE ROAD, PROCEED TO PIMVILLE, DROP OFF, PROCEED TO BARAGWANATH TAXI RANK, DROP OFF AND LOAD AND RETURN THE SAME ROUTE.
- 7.1.1.1 BEKKERSDAL MAIN TAXI RANK KHOMO-EA-HLABA (Origin), WESTERN AREAS MINE MAIN TAXI RANK (Destination) - GPWRDMGWTS0517(1000141001GV00050391)FROM BEKKERSDAL MAIN RANK KHOMO-EA-HLABA STREET, LOAD,TURN LEFT INTO R28 PROCEED, PROCEED PAST SIMUNYE SETTLEMENT, PROCEED TO FOUR WAY STOP, DROP OFF AND LOAD THEN TURN LEFT INTO N12, THEN TURN RIGHT INTO A PRIVATE ROAD LEADING STRAIGHT TO WESTERN AREAS MINE TAXI RANK, DROP OFF AND LOAD AND RETURN THE SAME ROUTE
- 7.1.1.1 BEKKERSDAL MAIN TAXI RANK KHOMO-EA-HLABA (Origin), WESTONARIA MAIN TAXI RANK (EDWARD STREET) (Destination) - GPWRDMGWTS0505(1000141001GU00050392)FROM BEKKERSDAL MAIN TAXI RANK, LOAD, TURN RIGHT INTO KHOMO-EA-HLABA STREET, PROCEED AND TURN LEFT INTO R28, PROCEED AND TURN RIGHT

INTO VAN DER BEIJL STREET. DROP OFF AND PICK UP, PROCEED TO GRINAKER, DROP OFF AND PICK UP, THEN TURN LEFT TO RAILWAY CROSSING, THEN TURN RIGHT INTO INDUSTRIAL AREA INTO DARFCALL STREET, PROCEED AND TURN LEFT INTO EDWARD AVENUE, PROCEED AND TURN RIGHT INTO THE WESTONARIA EDWARD STREET TAXI RANK. DROP OFF AND LOAD.

RETURN THE SAM EROUTE

ALTERNATIVELY: FROM R28, DROP OFF AT REAKAGA ROAD, PROCEED AND TURN BACK INTO EDWARD STREET, PROCEED ON EDWARD AND DROP OFF ALONG THE ROAD, PROCEED UNTIL YOU EBTER THE WESTONARION EDWARD STREET TAXI RANK

RETURN: TURN RIGHT INTO FORBES STREET, TURN LEFT INTO BOTHA STREET, TURN RIGHT INTO EDWARD STREET, AND PROCEED THROUGH THE SAME ROUTE TO BEKKERSDAL MAIN TAXI RANK.

- 7.1.1.1 BEKKERSDAL MAIN TAXI RANK KHOMO-EA-HLABA (Origin), CARLETONVILLE MAIN TAXI RANK (Destination) -GPWRDMGWTS0529(10001410000M10050393)FROM BEKKERSDAL TAXI RANK ON KHOMO-EA-HLABA STREET, LOAD, TURN LEFT INTO R28, PROCEED PAST SIMUNYE SETTLEMENT UNTIL FOURWAY STOP (JOHANNESBURG-POTCHEFSTROOM). TURN RIGHT INTO N12 WEST, PROCEED AND TURN RIGHT INTO R501, PROCEED TO COROBRICK, DROP OFF, PROCEED TO EAST-DRIEFONTEIN ROAD, DROP OFF, PROCEED TO WEST-DRIEFONTEIN ROAD, DROP OFF, PROCEED TO FOURWAY STOP, TURN RIGHT INTO AGNEW ROAD, PROCEED OVER RAILWAY LINE INTO AGATE STREET, PROCEED PASS ANNAN ROAD, THEN TURN INTO ONXY AVENUE, AND THEN TURN LEFT INTO CARLETONVILLE TAXI RANK, DROP OFF AND LOAD AND BACK THE SAME ROUTE
- 7.1.1.1 BEKKERSDAL MAIN TAXI RANK KHOMO-EA-HLABA (Origin), JOHANNESBURG WANDERES MAIN RANK (Destination) - GPWRDMGWTS0524(1000141001H600050394)FROM BEKKERSDAL TAXI RANK, LOAD, PROCEED INTO KHOMO-EA-HLABA STREET, PROCEED PASS BEKKERSDAL WEST CLINIC UNTIL STOP SIGN, TURN RIGHT INTO R28. AT THE FOUR-WAY STOP, TURN LEFT INTO N12, PROCEED PASS ZUURBEKOM GARAGE, DROP OFF AND PICK UP, PROCEED TO LENZ N12 ROBOT, DROP OFF ALONG THE ROAD, PROCEED PASS THE SOWETO TURN-OFF, PROCEED ON N12, TURN LEFT INTO M2 EAST AND THEN TURN INTO RISSIK STREET. TURN RIGHT INTO BREE STREET AND THEN TURN LEFT INTO WANDERERS STREET, PROCEED AND ENTER WANDERES TAXI RANK. DROP OFF AND LOAD AND BACK THE SAME ROUTE.
- 7.1.1.1 BEKKERSDAL MAIN TAXI RANK KHOMO-EA-HLABA (Origin), MACHAENENG TAXI RANK (Destination) -GPWRDMGWTS0547(1000141001H800050395)FROM BEKKERSDAL TAXI RANK, LOAD, TURN LEFT INTO KHOMO-EA-HLABA STREET, PROCEED AND TURN LEFT INTO R28 TO VEREENIGING, PROCEED AND PASS THE JHB-POTCH FOUR-WAY STOP. PROCEED ON R28 AND TURN LEFT INTO GOLDEN HIGHWAY, AND TURN RIGHT INTO EVATON. COLLECT HAWKERS FROM THE FOLLOWING ADDRESS – 293 AVENDAL RD, 276 BATES ROAD, 293 WEST ROAD, 380 AVONDAL ROAD, 277 AVONDAL RD BACK THE SAME ROUTE
- 7.1.1.1 WESTONARIA MAIN TAXI RANK (FORGES STREET) (Origin), RANDFONTEIN STATION MAIN TAXI RANK (Destination) - GPWRDMGWTS0501(1001GT1001G110050397)FROM WESTONARIA FORBES STREET MAIN TAXI RANK, LOAD, PROCEED INTO FORBES STREET, PROCEED INTO BOTHA STREET, PROCEED TO EDWARD STREET, PROCEED INTO R28, DROP-OFF AND LOAD NEXT TO SEGAETSHO ROAD, PROCEED TO NGQONYELA STREET, DROP -OFF AND PICK UP, PROCEED TO FOUR WAYS STOP, DROP OFF, PROCEED TO RANDFONTEIN MAIN REEF ROAD AND THEN TURN LEFT INTO TWEEDE STREET, TURN RIGHT INTO VILLAGE STREET, DROP OFF, PROCEED TO SUTHERLAND STREET, TURN RIGHT INTO RANDFONTEIN STATION MAIN TAXI RANK, DROP OFF AND LOAD. RETURN THE SAME ROUTE
- 7.1.1.1 BEKKERSDAL MAIN TAXI RANK KHOMO-EA-HLABA (Origin), RANDFONTEIN STATION MAIN TAXI RANK (Destination) - GPWRDMGWTS0525(1000141001G110050398)FROM KHOMO-EA-HLABA STREET, LOAD, TURN RIGHT INTO R28 TO RANDFONTEIN, PROCEED TO PELZVALLEY ROAD, DROP OFF AND PICK UP ALONG THE ROAD, PROCEED TO SEGAETSHO ROAD, DROP OFF AND PICK UP, PROCEED TO NGQONYELA STREET, DROP OFF AND PICK UP, PROCEED TO FOUR WAY STOP, DROP OFF, PROCEED TO RANDFONTEIN MAIN REEF ROAD, TURN LEFT INTO TWEEDE STREET, AND TURN RIGHT INTO VILLAGE STREET, DROP OFF, PROCEED TO SUTHERLAND STREET, TURN LEFT AND ENTER RANDFONTEIN STATION MAIN TAXI RANK, DROP OFF AND LOAD AND RETURN SAME ROUTE.
- 7.1.1.1 WESTONARIA MAIN TAXI RANK (DAVIES STREET) (Origin), LEEUDOORN MINE TAXI RANK (Destination) -GPWRDMGWTS0512(1000VO1001GY00050399)FROM WESTONARIA DAVIES STREET MAIN RANK, LOAD, TURN LEFT INTO PRESIDENT STEIN STREET, PROCEED AND TURN RIGHT INTO VAN BIEBEEK STREET, TURN RIGHT INTO JAN BLIGNAUT ROAD, PROCEED AND JOIN N12 LEADING TO POTCEFSTROOM, THEN TURN LEFT INTO A PRIVATE ROAD, DROP OFF AND LOAD, PROCEED PASS GLENHARVIE, THEN TURN RIGHT INTO A PRIVATE ROAD LEADING TO LEEUDORN MINE TAXI RANK, DROP OFF AND LOAD AND RETURN THE SAME ROUTE

- 7.1.1.2 WESTONARIA MAIN TAXI RANK (DAVIES STREET) (Origin), POORTJIE MAIN TAXI RANK (Destination) -GPWRDMGWTS0515(1000VO1001H000050400)FROM WESTONARIA DAVIES STREET RANK, LOAD, PROCEED INTO PRESIDENT STREET, PROCEED INTO NEPTUNUS STREET, THEN TURN RIGHT INTO R28, PROCEED PASS FOUR WAY STOP, ALONG R28 DROP OFF, PROCEED TO ENGEN GARAGE DROP OFF AND PICK UP, PROCEED TO JACHFONTEIN, DROP OFF AND PICK UP, PROCEED AND TURN LEFT INTO A ROAD LEADING TO POORTJIE MAIN RANK, DROP OFF AND LOAD AND RETURN THE SAME ROUTE
- 7.1.1.2 BEKKERSDAL MAIN TAXI RANK KHOMO-EA-HLABA (Origin), WESTERN AREAS MINE MAIN TAXI RANK (Destination) - GPWRDMGWTS0538(1000VO1001GV00050401)FROM BEKKERSDAL MAIN TAXI RANK, LOAD, TURN LEFT INTO KHOMO-EA-HLABA STREET, TURN LEFT INTO R28, PROCEED PAST SIMUNYE SETTLEMENT, TURN LEFT INTO N12, THEN TURN RIGHT INTO PRIVATE ROAD LEADING TO WESTERN AREAS MINE TAXI RANK, DROP OFF AND LOAD AND RETURN THE SAME ROUTE
- 7.1.1.2 WESTONARIA MAIN TAXI RANK (DAVIES STREET) (Origin), ELISBURG MINE TAXI RANK (Destination) -GPWRDMGWTS0509(1000VO1001GW00050402)FROM WESTONARIA DAVIES STREET RANK, LOAD, PROCEED INTO PRESIDENT STREET, PROCEED INTO VAN RIEBEECK STREET, PROCEED INTO NEPTUNUS STREET, THEN TURN RIGHT INTO R28, PROCEED PASS FOUR WAY STOP, DROP OFF AND PICK UP ALONG R28, PROCEED INTO R28 ROAD LEADING TO VEREENIGING, THEN TURN RIGHT INTO A PRIVATE ROAD PASSING HILLSHAVEN, DROP OFF AND PICK UP, THEN PROCEED INTO D1520 ROAD, TURN LEFT INTO A PRIVATE ROAD LEADING TO ELISBURG MINE TAXI RANK. DROP OFF AND LOAD AND RETURN THE SAME ROUTE.
- 7.1.1.2 WESTONARIA MAIN TAXI RANK (EDWARD STREET) (Origin), COOKE 3 MINE TAXI RANK (Destination) -GPWRDMGWTS0527(1001GU1001HB10050405)FROM WESTONARIA EDWARD STREET MAIN TAXI RANK, LOAD, TURN RIGHT FORBES STREET, PROCEED AND TURN LEFT INTO VAN REEBIEK STREET, TURN LEFT INTO NEPTUNUS STREET, TURN RIGHT INTO R28, TURN LEFT INTO N12, PROCEED PASS SIMUNYE EXT 4, TURN LEFT INTO COOK SECTION PRIVATE RD, PROCEED ACROSS RAILWAY LINE, PROCEED AND ENTER COOK 3 MINE TAXI RANK, DROP OFF AND LOAD. RETURN THE SAME ROUTE
- 7.1.1.2 WESTONARIA MAIN TAXI RANK (DAVIES STREET) (Origin), VENTERSPOST AND TOWNSHIP PICK UP POINT NEXT TO POST OFFICE (Destination) - GPWRDMGWTS0520(1001GU1001H100050406)FROM WESTONARIA FORBES RANK, LOAD, TURN LEFT INTO FORBES STREET, THEN LEFT INTO CONDRINGTON STREET, THEN RIGHT OVER THE RAILWAY CROSSING, PROCEED AND TURN LEFT INTO VANDERBIJL STREET, PROCEED STRAIGHT TO VENTERPOST MINE, DROP OFF AND LOAD, THEN PROCEED TO VENTERPOST TOWNSHIP, DROP OFF AND LOAD. AND RETURN THE SAME ROUTE.
- 7.1.1.2 WESTONARIA MAIN TAXI RANK (DAVIES STREET) (Origin), LENASIA & BARA STATION MAIN TAXI RANK (TRADE ROUTE MALL) (Destination) - GPWRDMGWTS0522(1000VO1001H300050403)FROM WESTONARIA DAVIES STREET RANK, LOAD, PROCEED INTO PRESIDENT STREET, PROCEED INTO VAN RIEBEECK STREET, PROCEED INTO NEPUTUNUS STREET, TURN RIGHT INTO R28, THEN LEFT INTO N12, PROCEED TO ZUURBEKOM GARAGE, DROP OFF AND LOAD, PROCEED INTO R558, LEADING TO LENASIA, PROCEED OVER THE RAILWAY CROSSING. PROCEED TO TRADE ROUTE MALL MAIN RANK, DROP OFF BACK, RETURN BACK TO N12 LEADING TO JOHANNESBURG, THEN TURN LEFT INTO OLD POTCHEFSTROOM ROAD, PROCEED TO PROTEA GARDEN MALL, DROP OFF, PROCEED TO MOROKA POLICE STATION, DROP OFF ALONG THE ROAD, PROCEED TO PIMVILLE, DROP OFF ALONG THE ROAD, PROCEED TO BARAGWANATH TAXI RANK, DROP OFF AND LOAD.

AND RETURN THE SAME ROUTE

7.1.1.2 WESTONARIA MAIN TAXI RANK (DAVIES STREET) (Origin), KLOOF MINE TAXI RANK (Destination) -GPWRDMGWTS0510(1000VO1001GX00050404)FROM WESTONARIA DAVIES STREET TAXI RANK, LOAD, TURN LEFT INTO PRESIDENT STYN STREET, TURN RIGHT INTO VAN RIEBEECK STREET, TURN RIGHT INTO JAN BLIGNAUT STREET, THEN TURN RIGHT INTO N12 LEADING TO POTCHEFSTROOM, THEN TURN LEFT INTO A PRIVATE ROAD, DROP OFF AND PICK UP, TURN LEFT INTO BURNSKLOOF DRIVE, DROP OFF NEXT TO TOTAL GARAGE, PROCEED AND TURN LEFT INTO WATERKLOOF STREET, PROCEED PASS FOURWAY STOP, TURN RIGHT INTO BLOMSKLOOF DRIVE, PROCEED AND DROP OFF AND PICK UP AT SPAR, PROCEED AND TURN RIGHT INTO DE VILLIERSKLOOF STREET, DROP OFF, PROCEED AND TURN LEFT INTO PROTEA AVENUE, DROP OFF, TURN BACK AT PINE STREET AND RETURN ALONG PROTEA AVENUE, TURN LEFT INTO GLENHARVIE ROAD, PROCEED PASS KLOOF MINE MAIN OFFICES, PROCEED AND TURN LEFT NEXT TO THE KLOOF OLD POST OFFICES, PROCEED AND TURN RIGHT INTO THE MINE MAIN GATE, PROCEED INTO THE MINE TAXI RANK, DROP OFF AND LOAD.RETURN THE SAME ROUTE

- 7.1.1.2 WESTONARIA MAIN TAXI RANK (DAVIES STREET) (Origin), RANDFONTEIN STATION MAIN TAXI RANK (Destination) - GPWRDMGWTS0526(1001GT1001G110050407)FROM FORBES STREET TAXI RANK, LOAD, PROCEED INTO FORBES STREET, PROCEED INTO BOTHA STREET, PROCEED UP TO EDWARDS STREET, TURN RIGHT INTO R28, PROCEED TO PEZVALLEY ROAD, DROP OFF, PROCEED TO SEGAETSHO ROAD DROP OFF, PROCEED TO NGQONYELA STREET, DROP OFF, PROCEED TO FOUR-WAY STOP, DROP OFF, PROCEED TO MAIN REEF ROAD IN RANDFONTEIN, TURN LEFT INTO TWEEDE STREET, TURN RIGHT INTO VILLAGE STREET, DROP OFF, PROCEED TO SUTHERLAND STREET, TURN LEFT INTO RANDFONTEIN STATION TAXI RANK, DROP OFF AND LOAD AND RETURN THE SAME ROUTE.
- 7.1.1.2 BEKKERSDAL MAIN TAXI RANK KHOMO-EA-HLABA (Origin), LEEUDOORN MINE TAXI RANK (Destination) -GPWRDMGWTS0511(1001H51001GY00051613)FROM BEKKERSDAL MAIN TAXI RANK, LOAD, TURN RIGHT INTO KHOMO-EA-HLABA STREET, PROCEED TO R28 ROAD, TURN LEFT INTO R28, THEN TURN RIGHT INTO N12, LEADING TO POTCHEFSTROOM, THEN TURN LEFT INTO A PRIVATE ROAD, DROP OFF AND LOAD, PROCEED PASS GLENHARVIE, THEN TURN RIGHT INTO A PRIVATE ROAD LEADING TO LEEUDORN MINE TAXI RANK DROP OFF AND LOAD AND RETURN THE SAME ROUTE.
- 7.1.1.2 WESTONARIA MAIN TAXI RANK (DAVIES STREET) (Origin), LIBANON MINE TAXI RANK (Destination) -GPWRDMGWTS0514(1000VO1001GZ00051614)FROM WESTONARIA DAVIES STREET TAXI RANK, LOAD, TURN LEFT INTO PRESIDENT STYN STREET, TURN RIGHT INTO BOTHA STREET WHICH JOINS BRIDGES STREET, THEN PROCEED STRAIGHT TO LIBANON MINE TAXI RANK. DROP OFF AND LOAD. AND RETURN THE SAME ROUTE
- 7.1.1.3 WESTONARIA MAIN TAXI RANK (DAVIES STREET) (Origin), CARLETONVILLE MAIN TAXI RANK (Destination) -GPWRDMGWTS0528(1000VO10000M10051617)FROM DAVIES STREET TAXI RANK, LOAD, PROCEED INTO ALLEN STREET, TURN RIGHT INTO BOTHA STREET, TURN LEFT INTO LIBANON GOLD MINE PRIVATE ROAD, THEN TURN RIGHT INTO N12 (JOHANNESBURG-POTCHEFSTROOM ROAD), THEN TURN RIGHT INTO R501, PROCEED PASS COROBRICK, DROP OFF, PROCEED TO EAST-DRIEFONTEIN ROAD, DROP OFF, PROCEED TO WEST-DRIEFONTEIN ROAD, DROP OFF, PROCEED TO FOUR WAY STOP, TURN INTO AGNEW STREET, PROCEED OVER RAILWAY LINE INTO AGATE STREET,PROCEED PASS ANNAN ROAD, THEN TURN INTO ONYX AVENUE, THEN TURN LEFT INTO CARLETONVILLE TAXI RANK, DROP OFF AND LOAD. AND BACK SAME ROUTE.
- 7.1.1.3 BEKKERSDAL MAIN TAXI RANK KHOMO-EA-HLABA (Origin), LIBANON MINE TAXI RANK (Destination) -GPWRDMGWTS0513(1001H51001GZ00050376)FROM BEKEKRSDAL MAIN RANK, LOAD, TURN LEFT INTO KHOMO-EA-HLABA STREET, PROCEED TO R28 ROAD,TURN LEFT INTO R28, TURN RIGHT INTO VANDERBIJL STREET, TURN LEFT AND PROCEED OVER THE RAIL-WAY CROSSING,THEN TURN RIGHT AND LEFT THEN PROCEED STRAIGHT AND TURN RIGHT INTO BRIDGES STREET, PROCEED STRAIGHT TO LIBANON MINE TAXI RANK, DROP OFF AND LOAD RETURN USING SAME ROUTE BACK TO BEKKERSDAL
- 7.1.1.3 BEKKERSDAL MAIN TAXI RANK KHOMO-EA-HLABA (Origin), POORTJIE MAIN TAXI RANK (Destination) -GWRDMGWTS0539(1001H51001H000050377)FROM BEKKERSDAL KHOMO-EA-HLABA TAXI RANK, LOAD, TURN LEFT INTO KHOMO-EA-HLABA STREET, PROCEED AND TURN LEFT INTO R28, PROCEED PASS FOURWAY STOP (JHB-POTCH), PROCEED ON R28 AND ENTER POORTJIE MAIN TAXI RANK, DROP OFF AND LOAD AND BACK USING SAME ROUTE TO BEKKERSDAL VIA WESTONARIA
- 7.1.1.3 BEKKERSDAL MAIN TAXI RANK KHOMO-EA-HLABA (Origin), KLOOF MINE TAXI RANK (Destination) -GPWRDMGWTS0519(1001H51001GX00050378)FROM BEKKERSDAL MAIN RANK INTO KHOMO-EA-HLABA STREET, LOAD, TURN LEFT INTO R28, PROCEED PAST SIMUNYE SETTLEMENT INTO FOURWAY STOP, THEN TURN RIGHT INTO N12, PROCEED TILL PROTEA, DROP OFF AND LOAD ALONG THE ROAD, PROCEED TILL LIBANON PRIVATE ROAD, DROP OFF AND PICK UP ALONG THE ROAD, PROCEED AND TURN LEFT INTO GLENHARVIE PRIVATE ROAD, PROCEED AND TURN LEFT INTO BARNSKLOOF DRIVE, DROP OFF AND PICK UP NEXT TO TOTAL GARAGE, PROCEED AND DROP OFF ALONG THE ROAD TILL STOP SIGN, THEN TURN LEFT INTO WATERSKLOOF STREET, PROCEED PASSING FOUR-WAY STOP, TURN RIGHT INTO BLOMSKLOOF STREET, DROP OFF AND PICK UP AT SPAR, PROCEED AND TURN RIGHT INTO DEVILLIERS KLOOF STREET, DROP OFF AND PICK UP AT SPAR, PROCEED AND TURN RIGHT INTO DEVILLIERS KLOOF STREET, DROP OFF AND PICK UP TILL T-JUNCTION, TURN LEFT INTO PROTEA STREET, PROCEED AND DROP OFF/PICK UP TILL PINE STREET AND RETURN THE SAME ROUTE, TURN LEFT INTO GLENHARVIE/KLOOF PRIVATE ROAD, PROCEED PASS KLOOF MINE OFFICES, DROP OFF AND PICK UP ALONG THE ROAD, PROCEED TO THREE WAY STOP AND TURN LEFT INTO KLOOF MINE TAXI RANK, DROP OFF AND LOAD AND BACK THE SAME ROUTE.
- 7.1.1.3 BEKKERSDAL MAIN TAXI RANK KHOMO-EA-HLABA (Origin), ELISBURG MINE TAXI RANK (Destination) -GPWRDMGWTS0518(1000141001GW00050379)FROM BEKKERSDAL MAIN RANK INTO KHOMO-EA-HLABA STREET, LOAD; PROCEED TO R28 ROAD, TURN LEFT INTO R28, THEN PROCEED STRAIGHT AND CROSS THE FOUR WAY STOP, DROP OFF AND PICK UP, THEN TURN RIGHT INTO A ROAD WHICH PASSES HILLSHAVEN,

THEN TURN LEFT INTO A ROAD LEADING TOWARD THE MINE AND TURN LEFT INTO A PRIVATE MINE ROAD LEADING TO ELISBURG MINE RANK AND RETURN THE SAME ROUTE

1) AOGPGP0110147 2) BK LEPHOTO 6307045638080 3	3) PO BOX 5301, ZUURBEKOM, WESTONARIA, 1780 GREATER WESTONARIA TRANSPORT SERVICES
4) not available New OL	5) 1 x 14 (Seating)
6)	Gazette Number: WR30 (18 Apr 2012)

7.1.) Proposed List of Routes

7.1.1.) Minibus taxi-type service

- 7.1.1.1. BEKKERSDAL MAIN TAXI RANK KHOMO-EA-HLABA (Origin), ELISBURG MINE TAXI RANK (Destination) -GPWRDMGWTS0518(1000141001GW00050379)FROM BEKKERSDAL MAIN RANK INTO KHOMO-EA-HLABA STREET, LOAD; PROCEED TO R28 ROAD, TURN LEFT INTO R28, THEN PROCEED STRAIGHT AND CROSS THE FOUR WAY STOP, DROP OFF AND PICK UP, THEN TURN RIGHT INTO A ROAD WHICH PASSES HILLSHAVEN, THEN TURN LEFT INTO A ROAD LEADING TOWARD THE MINE AND TURN LEFT INTO A PRIVATE MINE ROAD LEADING TO ELISBURG MINE RANK AND RETURN THE SAME ROUTE
- 7.1.1.2. BEKKERSDAL MAIN TAXI RANK KHOMO-EA-HLABA (Origin), KLOOF MINE TAXI RANK (Destination) -GPWRDMGWTS0519(1001H51001GX00050378)FROM BEKKERSDAL MAIN RANK INTO KHOMO-EA-HLABA STREET, LOAD, TURN LEFT INTO R28, PROCEED PAST SIMUNYE SETTLEMENT INTO FOURWAY STOP, THEN TURN RIGHT INTO N12, PROCEED TILL PROTEA, DROP OFF AND LOAD ALONG THE ROAD, PROCEED TILL LIBANON PRIVATE ROAD, DROP OFF AND PICK UP ALONG THE ROAD, PROCEED AND TURN LEFT INTO GLENHARVIE PRIVATE ROAD, PROCEED AND TURN LEFT INTO BARNSKLOOF DRIVE, DROP OFF AND PICK UP NEXT TO TOTAL GARAGE, PROCEED AND DROP OFF ALONG THE ROAD TILL STOP SIGN, THEN TURN LEFT INTO WATERSKLOOF STREET, PROCEED PASSING FOUR-WAY STOP, TURN RIGHT INTO BLOMSKLOOF STREET, DROP OFF AND PICK UP AT SPAR, PROCEED AND TURN RIGHT INTO DEVILLIERS KLOOF STREET, DROP OFF AND PICK UP TILL T-JUNCTION, TURN LEFT INTO PROTEA STREET, PROCEED AND DROP OFF/PICK UP TILL PINE STREET AND RETURN THE SAME ROUTE, TURN LEFT INTO GLENHARVIE/KLOOF PRIVATE ROAD, PROCEED PASS KLOOF MINE OFFICES, DROP OFF AND PICK UP ALONG THE ROAD, PROCEED TO THREE WAY STOP AND TURN LEFT INTO KLOOF MINE TAXI RANK, DROP OFF AND LOAD AND BACK THE SAME ROUTE.
- 7.1.1.3. BEKKERSDAL MAIN TAXI RANK KHOMO-EA-HLABA (Origin), LIBANON MINE TAXI RANK (Destination) -GPWRDMGWTS0513(1001H51001GZ00050376)FROM BEKEKRSDAL MAIN RANK, LOAD, TURN LEFT INTO KHOMO-EA-HLABA STREET, PROCEED TO R28 ROAD,TURN LEFT INTO R28, TURN RIGHT INTO VANDERBIJL STREET, TURN LEFT AND PROCEED OVER THE RAIL-WAY CROSSING,THEN TURN RIGHT AND LEFT THEN PROCEED STRAIGHT AND TURN RIGHT INTO BRIDGES STREET, PROCEED STRAIGHT TO LIBANON MINE TAXI RANK, DROP OFF AND LOAD RETURN USING SAME ROUTE BACK TO BEKKERSDAL
- 7.1.1.4. BEKKERSDAL MAIN TAXI RANK KHOMO-EA-HLABA (Origin), POORTJIE MAIN TAXI RANK (Destination) -GWRDMGWTS0539(1001H51001H000050377)FROM BEKKERSDAL KHOMO-EA-HLABA TAXI RANK, LOAD, TURN LEFT INTO KHOMO-EA-HLABA STREET, PROCEED AND TURN LEFT INTO R28, PROCEED PASS FOURWAY STOP (JHB-POTCH), PROCEED ON R28 AND ENTER POORTJIE MAIN TAXI RANK, DROP OFF AND LOAD AND BACK USING SAME ROUTE TO BEKKERSDAL VIA WESTONARIA
- 7.1.1.5. BEKKERSDAL MAIN TAXI RANK KHOMO-EA-HLABA (Origin), LEEUDOORN MINE TAXI RANK (Destination) -GPWRDMGWTS0511(1001H51001GY00051613)FROM BEKKERSDAL MAIN TAXI RANK, LOAD, TURN RIGHT INTO KHOMO-EA-HLABA STREET, PROCEED TO R28 ROAD, TURN LEFT INTO R28, THEN TURN RIGHT INTO N12, LEADING TO POTCHEFSTROOM, THEN TURN LEFT INTO A PRIVATE ROAD, DROP OFF AND LOAD, PROCEED PASS GLENHARVIE, THEN TURN RIGHT INTO A PRIVATE ROAD LEADING TO LEEUDORN MINE TAXI RANK DROP OFF AND LOAD AND RETURN THE SAME ROUTE.
- 7.1.1.6. WESTONARIA MAIN TAXI RANK (DAVIES STREET) (Origin), CARLETONVILLE MAIN TAXI RANK (Destination) -GPWRDMGWTS0528(1000VO10000M10051617)FROM DAVIES STREET TAXI RANK, LOAD, PROCEED INTO ALLEN STREET, TURN RIGHT INTO BOTHA STREET, TURN LEFT INTO LIBANON GOLD MINE PRIVATE ROAD, THEN TURN RIGHT INTO N12 (JOHANNESBURG-POTCHEFSTROOM ROAD), THEN TURN RIGHT INTO R501, PROCEED PASS COROBRICK, DROP OFF, PROCEED TO EAST-DRIEFONTEIN ROAD, DROP OFF, PROCEED TO WEST-DRIEFONTEIN ROAD, DROP OFF, PROCEED TO FOUR WAY STOP, TURN INTO AGNEW STREET, PROCEED OVER RAILWAY LINE INTO AGATE STREET,PROCEED PASS ANNAN ROAD, THEN TURN INTO ONYX

AVENUE, THEN TURN LEFT INTO CARLETONVILLE TAXI RANK, DROP OFF AND LOAD. AND BACK SAME ROUTE.

- 7.1.1.7. WESTONARIA MAIN TAXI RANK (DAVIES STREET) (Origin), RANDFONTEIN STATION MAIN TAXI RANK (Destination) - GPWRDMGWTS0526(1001GT1001G110050407)FROM FORBES STREET TAXI RANK, LOAD, PROCEED INTO FORBES STREET, PROCEED INTO BOTHA STREET, PROCEED UP TO EDWARDS STREET, TURN RIGHT INTO R28, PROCEED TO PEZVALLEY ROAD, DROP OFF, PROCEED TO SEGAETSHO ROAD DROP OFF, PROCEED TO NGQONYELA STREET, DROP OFF, PROCEED TO FOUR-WAY STOP, DROP OFF, PROCEED TO MAIN REEF ROAD IN RANDFONTEIN, TURN LEFT INTO TWEEDE STREET, TURN RIGHT INTO VILLAGE STREET, DROP OFF, PROCEED TO SUTHERLAND STREET, TURN LEFT INTO RANDFONTEIN STATION TAXI RANK, DROP OFF AND LOAD AND RETURN THE SAME ROUTE.
- 7.1.1.8. WESTONARIA MAIN TAXI RANK (DAVIES STREET) (Origin), LIBANON MINE TAXI RANK (Destination) -GPWRDMGWTS0514(1000VO1001GZ00051614)FROM WESTONARIA DAVIES STREET TAXI RANK, LOAD, TURN LEFT INTO PRESIDENT STYN STREET, TURN RIGHT INTO BOTHA STREET WHICH JOINS BRIDGES STREET, THEN PROCEED STRAIGHT TO LIBANON MINE TAXI RANK. DROP OFF AND LOAD. AND RETURN THE SAME ROUTE
- 7.1.1.9. WESTONARIA MAIN TAXI RANK (EDWARD STREET) (Origin), COOKE 3 MINE TAXI RANK (Destination) -GPWRDMGWTS0527(1001GU1001HB10050405)FROM WESTONARIA EDWARD STREET MAIN TAXI RANK, LOAD, TURN RIGHT FORBES STREET, PROCEED AND TURN LEFT INTO VAN REEBIEK STREET, TURN LEFT INTO NEPTUNUS STREET, TURN RIGHT INTO R28, TURN LEFT INTO N12, PROCEED PASS SIMUNYE EXT 4, TURN LEFT INTO COOK SECTION PRIVATE RD, PROCEED ACROSS RAILWAY LINE, PROCEED AND ENTER COOK 3 MINE TAXI RANK, DROP OFF AND LOAD. RETURN THE SAME ROUTE
- 7.1.1.1 WESTONARIA MAIN TAXI RANK (DAVIES STREET) (Origin), KLOOF MINE TAXI RANK (Destination) -GPWRDMGWTS0510(1000VO1001GX00050404)FROM WESTONARIA DAVIES STREET TAXI RANK, LOAD, TURN LEFT INTO PRESIDENT STYN STREET, TURN RIGHT INTO VAN RIEBEECK STREET, TURN RIGHT INTO JAN BLIGNAUT STREET, THEN TURN RIGHT INTO N12 LEADING TO POTCHEFSTROOM, THEN TURN LEFT INTO A PRIVATE ROAD, DROP OFF AND PICK UP, TURN LEFT INTO BURNSKLOOF DRIVE, DROP OFF NEXT TO TOTAL GARAGE, PROCEED AND TURN LEFT INTO WATERKLOOF STREET, PROCEED PASS FOURWAY STOP, TURN RIGHT INTO BLOMSKLOOF DRIVE, PROCEED AND DROP OFF AND PICK UP AT SPAR, PROCEED AND TURN RIGHT INTO BLOMSKLOOF STREET, DROP OFF, PROCEED AND TURN LEFT INTO PROTEA AVENUE, DROP OFF, TURN BACK AT PINE STREET AND RETURN ALONG PROTEA AVENUE, TURN LEFT INTO GLENHARVIE ROAD, PROCEED PASS KLOOF MINE MAIN OFFICES, PROCEED AND TURN LEFT INTO THE KLOOF OLD POST OFFICES, PROCEED AND TURN RIGHT INTO THE MINE MAIN GATE, PROCEED INTO THE MINE TAXI RANK, DROP OFF AND LOAD.RETURN THE SAME ROUTE
- 7.1.1.1 WESTONARIA MAIN TAXI RANK (DAVIES STREET) (Origin), VENTERSPOST AND TOWNSHIP PICK UP POINT NEXT TO POST OFFICE (Destination) - GPWRDMGWTS0520(1001GU1001H100050406)FROM WESTONARIA FORBES RANK, LOAD, TURN LEFT INTO FORBES STREET, THEN LEFT INTO CONDRINGTON STREET, THEN RIGHT OVER THE RAILWAY CROSSING, PROCEED AND TURN LEFT INTO VANDERBIJL STREET, PROCEED STRAIGHT TO VENTERPOST MINE, DROP OFF AND LOAD, THEN PROCEED TO VENTERPOST TOWNSHIP, DROP OFF AND LOAD. AND RETURN THE SAME ROUTE.
- 7.1.1.1 WESTONARIA MAIN TAXI RANK (DAVIES STREET) (Origin), POORTJIE MAIN TAXI RANK (Destination) -GPWRDMGWTS0515(1000VO1001H000050400)FROM WESTONARIA DAVIES STREET RANK, LOAD, PROCEED INTO PRESIDENT STREET, PROCEED INTO NEPTUNUS STREET, THEN TURN RIGHT INTO R28, PROCEED PASS FOUR WAY STOP, ALONG R28 DROP OFF, PROCEED TO ENGEN GARAGE DROP OFF AND PICK UP, PROCEED TO JACHFONTEIN, DROP OFF AND PICK UP, PROCEED AND TURN LEFT INTO A ROAD LEADING TO POORTJIE MAIN RANK, DROP OFF AND LOAD AND RETURN THE SAME ROUTE
- 7.1.1.1 WESTONARIA MAIN TAXI RANK (DAVIES STREET) (Origin), ELISBURG MINE TAXI RANK (Destination) -GPWRDMGWTS0509(1000VO1001GW00050402)FROM WESTONARIA DAVIES STREET RANK, LOAD, PROCEED INTO PRESIDENT STREET, PROCEED INTO VAN RIEBEECK STREET, PROCEED INTO NEPTUNUS STREET, THEN TURN RIGHT INTO R28, PROCEED PASS FOUR WAY STOP, DROP OFF AND PICK UP ALONG R28, PROCEED INTO R28 ROAD LEADING TO VEREENIGING, THEN TURN RIGHT INTO A PRIVATE ROAD PASSING HILLSHAVEN, DROP OFF AND PICK UP, THEN PROCEED INTO D1520 ROAD, TURN LEFT INTO A PRIVATE ROAD LEADING TO ELISBURG MINE TAXI RANK. DROP OFF AND LOAD AND RETURN THE SAME ROUTE.
- 7.1.1.1 WESTONARIA MAIN TAXI RANK (DAVIES STREET) (Origin), LENASIA & BARA STATION MAIN TAXI RANK (TRADE ROUTE MALL) (Destination) GPWRDMGWTS0522(1000VO1001H300050403)FROM WESTONARIA DAVIES

STREET RANK, LOAD, PROCEED INTO PRESIDENT STREET, PROCEED INTO VAN RIEBEECK STREET, PROCEED INTO NEPUTUNUS STREET, TURN RIGHT INTO R28, THEN LEFT INTO N12, PROCEED TO ZUURBEKOM GARAGE, DROP OFF AND LOAD, PROCEED INTO R558, LEADING TO LENASIA, PROCEED OVER THE RAILWAY CROSSING, PROCEED TO TRADE ROUTE MALL MAIN RANK, DROP OFF BACK, RETURN BACK TO N12 LEADING TO JOHANNESBURG, THEN TURN LEFT INTO OLD POTCHEFSTROOM ROAD, PROCEED TO PROTEA GARDEN MALL, DROP OFF, PROCEED TO MOROKA POLICE STATION, DROP OFF ALONG THE ROAD, PROCEED TO BARAGWANATH TAXI RANK, DROP OFF AND LOAD.

AND RETURN THE SAME ROUTE

- 7.1.1.1 BEKKERSDAL MAIN TAXI RANK KHOMO-EA-HLABA (Origin), WESTERN AREAS MINE MAIN TAXI RANK (Destination) - GPWRDMGWTS0538(1000VO1001GV00050401)FROM BEKKERSDAL MAIN TAXI RANK, LOAD, TURN LEFT INTO KHOMO-EA-HLABA STREET, TURN LEFT INTO R28, PROCEED PAST SIMUNYE SETTLEMENT, TURN LEFT INTO N12, THEN TURN RIGHT INTO PRIVATE ROAD LEADING TO WESTERN AREAS MINE TAXI RANK, DROP OFF AND LOAD. AND RETURN THE SAME ROUTE
- 7.1.1.1 BEKKERSDAL MAIN TAXI RANK KHOMO-EA-HLABA (Origin), MACHAENENG TAXI RANK (Destination) -GPWRDMGWTS0547(1000141001H800050395)FROM BEKKERSDAL TAXI RANK, LOAD, TURN LEFT INTO KHOMO-EA-HLABA STREET, PROCEED AND TURN LEFT INTO R28 TO VEREENIGING, PROCEED AND PASS THE JHB-POTCH FOUR-WAY STOP. PROCEED ON R28 AND TURN LEFT INTO GOLDEN HIGHWAY, AND TURN RIGHT INTO EVATON. COLLECT HAWKERS FROM THE FOLLOWING ADDRESS – 293 AVENDAL RD, 276 BATES ROAD, 293 WEST ROAD, 380 AVONDAL ROAD, 277 AVONDAL RD BACK THE SAME ROUTE
- 7.1.1.1 BEKKERSDAL MAIN TAXI RANK KHOMO-EA-HLABA (Origin), RANDFONTEIN STATION MAIN TAXI RANK (Destination) - GPWRDMGWTS0525(1000141001G110050398)FROM KHOMO-EA-HLABA STREET, LOAD, TURN RIGHT INTO R28 TO RANDFONTEIN, PROCEED TO PELZVALLEY ROAD, DROP OFF AND PICK UP ALONG THE ROAD, PROCEED TO SEGAETSHO ROAD, DROP OFF AND PICK UP, PROCEED TO NGQONYELA STREET, DROP OFF AND PICK UP, PROCEED TO FOUR WAY STOP, DROP OFF, PROCEED TO RANDFONTEIN MAIN REEF ROAD, TURN LEFT INTO TWEEDE STREET, AND TURN RIGHT INTO VILLAGE STREET, DROP OFF, PROCEED TO SUTHERLAND STREET, TURN LEFT AND ENTER RANDFONTEIN STATION MAIN TAXI RANK, DROP OFF AND LOAD AND RETURN SAME ROUTE.
- 7.1.1.1 WESTONARIA MAIN TAXI RANK (DAVIES STREET) (Origin), LEEUDOORN MINE TAXI RANK (Destination) -GPWRDMGWTS0512(1000VO1001GY00050399)FROM WESTONARIA DAVIES STREET MAIN RANK, LOAD, TURN LEFT INTO PRESIDENT STEIN STREET, PROCEED AND TURN RIGHT INTO VAN BIEBEEK STREET, TURN RIGHT INTO JAN BLIGNAUT ROAD, PROCEED AND JOIN N12 LEADING TO POTCEFSTROOM, THEN TURN LEFT INTO A PRIVATE ROAD, DROP OFF AND LOAD, PROCEED PASS GLENHARVIE, THEN TURN RIGHT INTO A PRIVATE ROAD LEADING TO LEEUDORN MINE TAXI RANK, DROP OFF AND LOAD AND RETURN THE SAME ROUTE
- 7.1.1.1 WESTONARIA MAIN TAXI RANK (FORGES STREET) (Origin), RANDFONTEIN STATION MAIN TAXI RANK (Destination) - GPWRDMGWTS0501(1001GT1001G110050397)FROM WESTONARIA FORBES STREET MAIN TAXI RANK, LOAD, PROCEED INTO FORBES STREET, PROCEED INTO BOTHA STREET, PROCEED TO EDWARD STREET, PROCEED INTO R28, DROP-OFF AND LOAD NEXT TO SEGAETSHO ROAD, PROCEED TO NGQONYELA STREET, DROP -OFF AND PICK UP, PROCEED TO FOUR WAYS STOP, DROP OFF, PROCEED TO RANDFONTEIN MAIN REEF ROAD AND THEN TURN LEFT INTO TWEEDE STREET, TURN RIGHT INTO VILLAGE STREET, DROP OFF, PROCEED TO SUTHERLAND STREET, TURN RIGHT INTO RANDFONTEIN STATION MAIN TAXI RANK, DROP OFF AND LOAD. RETURN THE SAME ROUTE
- 7.1.1.2 BEKKERSDAL MAIN TAXI RANK KHOMO-EA-HLABA (Origin), WESTERN AREAS MINE MAIN TAXI RANK (Destination) - GPWRDMGWTS0517(1000141001GV00050391)FROM BEKKERSDAL MAIN RANK KHOMO-EA-HLABA STREET, LOAD,TURN LEFT INTO R28 PROCEED, PROCEED PAST SIMUNYE SETTLEMENT, PROCEED TO FOUR WAY STOP, DROP OFF AND LOAD THEN TURN LEFT INTO N12, THEN TURN RIGHT INTO A PRIVATE ROAD LEADING STRAIGHT TO WESTERN AREAS MINE TAXI RANK, DROP OFF AND LOAD AND RETURN THE SAME ROUTE
- 7.1.1.2 BEKKERSDAL MAIN TAXI RANK KHOMO-EA-HLABA (Origin), CARLETONVILLE MAIN TAXI RANK (Destination) -GPWRDMGWTS0529(10001410000M10050393)FROM BEKKERSDAL TAXI RANK ON KHOMO-EA-HLABA STREET, LOAD, TURN LEFT INTO R28, PROCEED PAST SIMUNYE SETTLEMENT UNTIL FOURWAY STOP (JOHANNESBURG-POTCHEFSTROOM). TURN RIGHT INTO N12 WEST, PROCEED AND TURN RIGHT INTO R501, PROCEED TO COROBRICK, DROP OFF, PROCEED TO EAST-DRIEFONTEIN ROAD, DROP OFF, PROCEED TO WEST-DRIEFONTEIN ROAD, DROP OFF, PROCEED TO FOURWAY STOP, TURN RIGHT INTO AGNEW ROAD, PROCEED OVER RAILWAY LINE INTO AGATE STREET, PROCEED PASS ANNAN ROAD, THEN TURN INTO ANY

AVENUE, AND THEN TURN LEFT INTO CARLETONVILLE TAXI RANK, DROP OFF AND LOAD AND BACK THE SAME ROUTE

- 7.1.1.2 BEKKERSDAL MAIN TAXI RANK KHOMO-EA-HLABA (Origin), JOHANNESBURG WANDERES MAIN RANK (Destination) - GPWRDMGWTS0524(1000141001H600050394)FROM BEKKERSDAL TAXI RANK, LOAD, PROCEED INTO KHOMO-EA-HLABA STREET, PROCEED PASS BEKKERSDAL WEST CLINIC UNTIL STOP SIGN, TURN RIGHT INTO R28. AT THE FOUR-WAY STOP, TURN LEFT INTO N12, PROCEED PASS ZUURBEKOM GARAGE, DROP OFF AND PICK UP, PROCEED TO LENZ N12 ROBOT, DROP OFF ALONG THE ROAD, PROCEED PASS THE SOWETO TURN-OFF, PROCEED ON N12, TURN LEFT INTO M2 EAST AND THEN TURN INTO RISSIK STREET. TURN RIGHT INTO BREE STREET AND THEN TURN LEFT INTO WANDERERS STREET, PROCEED AND ENTER WANDERES TAXI RANK. DROP OFF AND LOAD AND BACK THE SAME ROUTE.
- 7.1.1.2 BEKKERSDAL MAIN TAXI RANK KHOMO-EA-HLABA (Origin), WESTONARIA MAIN TAXI RANK (EDWARD STREET) (Destination) - GPWRDMGWTS0505(1000141001GU00050392)FROM BEKKERSDAL MAIN TAXI RANK, LOAD, TURN RIGHT INTO KHOMO-EA-HLABA STREET, PROCEED AND TURN LEFT INTO R28, PROCEED AND TURN RIGHT INTO VAN DER BEIJL STREET. DROP OFF AND PICK UP, PROCEED TO GRINAKER, DROP OFF AND PICK UP, THEN TURN LEFT TO RAILWAY CROSSING, THEN TURN RIGHT INTO INDUSTRIAL AREA INTO DARFCALL STREET, PROCEED AND TURN LEFT INTO EDWARD AVENUE, PROCEED AND TURN RIGHT INTO THE WESTONARIA EDWARD STREET TAXI RANK. DROP OFF AND LOAD.

RETURN THE SAM EROUTE

ALTERNATIVELY: FROM R28, DROP OFF AT REAKAGA ROAD, PROCEED AND TURN BACK INTO EDWARD STREET, PROCEED ON EDWARD AND DROP OFF ALONG THE ROAD, PROCEED UNTIL YOU EBTER THE WESTONARION EDWARD STREET TAXI RANK

RETURN: TURN RIGHT INTO FORBES STREET, TURN LEFT INTO BOTHA STREET, TURN RIGHT INTO EDWARD STREET, AND PROCEED THROUGH THE SAME ROUTE TO BEKKERSDAL MAIN TAXI RANK.

- 7.1.1.2 BEKKERSDAL MAIN TAXI RANK KHOMO-EA-HLABA (Origin), LENASIA & BARA MAIN TAXI RANK (STATRADE ROUTE MALL) (Destination) GPWRDMGWTS0521(1000141001H200050390)FROM BEKKERSDAL MAIN RANK, RIGHT INTO KHOMO-EA-HLABA STREET, LOAD, THEN TURN LEFT INTO R28, THEN TURN LEFT INTO N12 LEADING TO JOHANNESBURG, THEN TURN RIGHT INTO R558 LEADING TO LENASIA, THEN TURN LEFT AND PROCEED OVER THE RAILWAY CROSSING, PROCEED TO MAIN RANK TRADE ROUTE MALL, DROP OFF, THEN BACK TO N12 LEADING TO JOHANNESBURG, THEN TURN LEFT INTO N12 NTO R558 LEADING TO LENASIA, THEN TURN LEFT AND PROCEED OVER THE RAILWAY CROSSING, PROCEED TO MAIN RANK TRADE ROUTE MALL, DROP OFF, THEN BACK TO N12 LEADING TO JOHANNESBURG, THEN TURN LEFT INTO OLD POTCHEFSTROOM ROAD, STRAIGHT, PASS PROTEA GARDENS MALL, DROP OFF, PROCEED TO MOROKA POLICE STATION, DROP OFF ALONG THE ROAD, PROCEED TO PIMVILLE, DROP OFF, PROCEED TO BARAGWANATH TAXI RANK, DROP OFF AND LOAD AND RETURN THE SAME ROUTE.
- 7.1.1.2 BEKKERSDAL MAIN TAXI RANK KHOMO-EA-HLABA (Origin), VENTERSPOST AND TOWNSHIP PICK UP POINT NEXT TO POST OFFICE (Destination) - GPWRDMGWTS0532(1000141001H100050387)FROM BEKKERSDAL MAIN RANK, LOAD, TURN LEFT INTO KHOMO-EA-HLABA STREET, PROCEED STRAIGHT AND PASS THE R28, TURN RIGHT INTO A ROAD LEADING TO VENTERSPOST, PROCEED AND DROP OFF AT STOP SIGN, TURN RIGHT INTO VENTERSPOST PRIVATE ROAD, PROCEED AND ENTER VENTERSPOST TOWNSHIP TEMPORARY TAXI RANK NEXT TO POST OFFICE, DROP OFF AND LOAD. RETURN BACK THE SAME ROUTE
- 7.1.1.2 BEKKERSDAL MAIN TAXI RANK KHOMO-EA-HLABA (Origin), COOKE 1, 2,3 & DOORNKOP MINE TAXI RANK (Destination) - GPWRDMGWTS0530(1000141001HA10050389)FROM BEKKERSDAL MAIN RANK, LOAD, TURN LEFT INTO KHOMO-EA-HLABA STREET, TURN LEFT INTO PANYA-PANYA STREET, THEN PROCEED TOWARDS THE NORTH-WEST, EXIT INTO THE ROAD BETWEEN R28 & R559, THEN TURN RIGHT INTO COOKE 2 MINE RANK, DROP OFF AND LOAD, PROCEED TO COOKE 3 MINE RANK, DROP OFF AND LOAD,PROCEED TO COOKE 1 MINE RANK, DROP OFF AND LOAD,RETURN BACK TO R559, PROCEED AND TURN LEFT INTO R558, PROCEED AND RETURN THE SAME ROUTE TO BEKKERSDAL
- 7.1.1.2 BEKKERSDAL MAIN TAXI RANK KHOMO-EA-HLABA (Origin), LERATON HOSPITAL TAXI RANK (Destination) -GPWRDMGWTS0531(1000141001H910050388)FROM BEKKERSDAL MAIN RANK, LOAD, TURN LEFT INTO KHOMO-EA-HLABA STREET, TURN LEFT INTO PANYA-PANYA STREET, PROCEED TO THE NORTH WEST EXIT, TURN RIGHT INTO THE ROAD BETWEEN R28 & R558, THEN STRAIGHT AND TURN LEFT INTO R559. THEN STRAIGHT AND PASS A FOURWAY STOP, AND LEFT INTO LERATONG HOSPITAL MAIN TAXI RANK, DROP OFF AND LOAD. AND RETURN SAME ROUTE
- 7.1.1.2 BEKKERSDAL MAIN TAXI RANK KHOMO-EA-HLABA (Origin), CARLETONVILLE MAIN TAXI RANK (Destination) GPWRDMGWTS0535(10001410000M10050385)FROM BEKKERSDAL MAIN RANK, LOAD, TURN LEFT INTO

KHOMO-EA-HLABA STREET, PROCEED AND TURN LEFT INTO R28, PROCEED TILL FOUR-WAY STOP (JHB-POTCH), TURN RIGHT INTO N12 WEST, PROCEED AND TURN RIGHT INTO R501, PROCEED UNTIL FOUR-WAY STOP, TURN RIGHT INTO ADNEW STREET, PROCEED OVER RAILWAY LINE INTO AGATE STREET, PROCEED ACROSS ANNAN ROAD, PROCEED INTO ONXY AVENUE, THEN TURN LEFT INTO CARLETONVILLE TAXI RANK, DROP OFF AND LOAD AND BACK THE SAME ROUTE

- 7.1.1.2 BEKKERSDAL MAIN TAXI RANK KHOMO-EA-HLABA (Origin), ELISBURG MINE TAXI RANK (Destination) -GPWRDMGWTS0537(1000141001GW00050386)FROM BEKKERSDAL MAIN RANK, LOAD, TURN LEFT INTO KHOMO-EA-HLABA STREET, PROCEED AND TURN LEFT INTO R28,TURN RIGHT INTO N12, PROCEED STRAIGHT UNTIL TURNING RIGHT INTO ROAD PASSING HILLSHAVEN, TURN LEFT INTO ROAD LEADING TO ELISBURG MINE TAXI RANK, DROP OFF AND LOAD AND RETURN BACK TO BEKKERSDAL PASS WESTONARIA
- 7.1.1.3 BEKKERSDAL MAIN TAXI RANK KHOMO-EA-HLABA (Origin), LEEUDOORN MINE TAXI RANK (Destination) -GPWRDMGWTS0533(1000141001GY00050382)FROM BEKKERSDAL MAIN RANK, LOAD, TURN LEFT INTO KHOMO-EA-HLABA STREET, PROCEED AND TURN LEFT INTO R28, THEN TURN RIGHT INTO N12, TURN LEFT INTO PRIVATE ROAD PASSING GLENHARVIE, THEN TURN RIGHT INTO LEEUDORN MINE TAXI RANK, DROP OFF AND LOAD. AND RETURN SAME ROUTE
- 7.1.1.3 BEKKERSDAL MAIN TAXI RANK KHOMO-EA-HLABA (Origin), LIBANON MINE TAXI RANK (Destination) -GPWRDMGWTS0534(1000141001GZ00050383)FROM BEKEKRSDAL MAIN RANK, LOAD, TURN LEFT INTO KHOMO-EA-HLABA STREET, PROCEED AND TURN LEFT INTO R28, TURN RIGHT INTO VANDERBIJL STREET, TURN LEFT AND PROCEED OVER RAILWAY LINE, TURN RIGHT INTO BRIDGES STREET, THEN PROCEED STRAIGHT TO LIBANON MINE TAXI RANK, DROP OFF AND LOAD RETURN USING SAME ROUTE BACK TO BEKKERSDAL
- 7.1.1.3 BEKKERSDAL MAIN TAXI RANK KHOMO-EA-HLABA (Origin), KLOOF MINE TAXI RANK (Destination) -GWRDMGWTS0536(1000141001GX00050384)FROM BEKKERSDAL MAIN RANK, LOAD, TURN LEFT INTO KHOMO-EA-HLABA STREET, PROCEED AND TURN LEFT INTO R28, TURN RIGHT INTO N12, THEN TURN LEFT INTO ROAD PASSING GLENHARVIE, THEN TURN LEFT INTO PRIVATE ROAD LEADING STRAIGHT TO KLOOF MINE TAXI RANK, DROP OFF AND LOAD AND RETURN BACK SAME ROUTE
- 7.1.1.3 BEKKERSDAL MAIN TAXI RANK KHOMO-EA-HLABA (Origin), POORTJIE MAIN TAXI RANK (Destination) -GPWRDMGWTS0516(1000141001H000050380)FROM BEKKERSDAL MAIN RANK KHOMO-EA-HLABA STREET, LOAD, TURN LEFT INTO R28, PROCEED PAST SIMUNYE SETTLEMENT, PROCEED PASS FOUR WAY STOP, PROCEED ALONG R28 TO ENGEN GARAGE, DROP OFF AND PICK UP, THEN PROCEED STRAIGHT ALONG A ROAD LEADING TO VEREENIGING THEN TURN LEFT INTO A ROAD LEADING TO POORTJIE TAXI RANK, DROP OFF AND LOAD AND RETURN THE SAME ROUTE.
- 7.1.1.3 WESTONARIA MAIN TAXI RANK (DAVIES STREET) (Origin), WESTERN AREAS MINE MAIN TAXI RANK (Destination) - GPWRDMGWTS0508(1000141001GV00050381)FROM WESTONARIA DAVIES STREET RANK, LOAD, PROCEED INTO PRESIDENT STREET, PROCEED INTO VAN RIEBECK STREET, PROCEED INTO NEPTUNUS STREET, THEN TURN RIGHT INTO R28, PROCEED AND TURN LEFT INTO N12, THEN TURN RIGHT INTO A PRIVATE ROAD LEADING STRAIGHT TO WESTERN AREAS MINE TAXI RANK, DROP OFF AND LOAD AND RETURN THE SAME ROUTE.

1) AOGPGP0110147 2) A2 9	2 MRAJI 6410085629082	,	STREET, BEKKERSDAL, , 1779 GREATER WESTONARIA SERVICES
4) not available New		5) 1 x 14 (Seating))
6)		Gazette Number:	WR30 (18 Apr 2012)

7.1.) Proposed List of Routes

7.1.1.) Minibus taxi-type service

7.1.1.1. BEKKERSDAL MAIN TAXI RANK KHOMO-EA-HLABA (Origin), POORTJIE MAIN TAXI RANK (Destination) -GPWRDMGWTS0516(1000141001H000050380)FROM BEKKERSDAL MAIN RANK KHOMO-EA-HLABA STREET, LOAD, TURN LEFT INTO R28, PROCEED PAST SIMUNYE SETTLEMENT, PROCEED PASS FOUR WAY STOP, PROCEED ALONG R28 TO ENGEN GARAGE, DROP OFF AND PICK UP, THEN PROCEED STRAIGHT ALONG A ROAD LEADING TO VEREENIGING THEN TURN LEFT INTO A ROAD LEADING TO POORTJIE TAXI RANK, DROP OFF AND LOAD AND RETURN THE SAME ROUTE.

- 7.1.1.2. BEKKERSDAL MAIN TAXI RANK KHOMO-EA-HLABA (Origin), LIBANON MINE TAXI RANK (Destination) -GPWRDMGWTS0513(1001H51001GZ00050376)FROM BEKEKRSDAL MAIN RANK, LOAD, TURN LEFT INTO KHOMO-EA-HLABA STREET, PROCEED TO R28 ROAD,TURN LEFT INTO R28, TURN RIGHT INTO VANDERBIJL STREET, TURN LEFT AND PROCEED OVER THE RAIL-WAY CROSSING,THEN TURN RIGHT AND LEFT THEN PROCEED STRAIGHT AND TURN RIGHT INTO BRIDGES STREET, PROCEED STRAIGHT TO LIBANON MINE TAXI RANK, DROP OFF AND LOAD RETURN USING SAME ROUTE BACK TO BEKKERSDAL
- 7.1.1.3. WESTONARIA MAIN TAXI RANK (DAVIES STREET) (Origin), WESTERN AREAS MINE MAIN TAXI RANK (Destination) - GPWRDMGWTS0508(1000141001GV00050381)FROM WESTONARIA DAVIES STREET RANK, LOAD, PROCEED INTO PRESIDENT STREET, PROCEED INTO VAN RIEBECK STREET, PROCEED INTO NEPTUNUS STREET, THEN TURN RIGHT INTO R28, PROCEED AND TURN LEFT INTO N12, THEN TURN RIGHT INTO A PRIVATE ROAD LEADING STRAIGHT TO WESTERN AREAS MINE TAXI RANK, DROP OFF AND LOAD AND RETURN THE SAME ROUTE.
- 7.1.1.4. BEKKERSDAL MAIN TAXI RANK KHOMO-EA-HLABA (Origin), LEEUDOORN MINE TAXI RANK (Destination) -GPWRDMGWTS0533(1000141001GY00050382)FROM BEKKERSDAL MAIN RANK, LOAD, TURN LEFT INTO KHOMO-EA-HLABA STREET, PROCEED AND TURN LEFT INTO R28, THEN TURN RIGHT INTO N12, TURN LEFT INTO PRIVATE ROAD PASSING GLENHARVIE, THEN TURN RIGHT INTO LEEUDORN MINE TAXI RANK, DROP OFF AND LOAD. AND RETURN SAME ROUTE
- 7.1.1.5. BEKKERSDAL MAIN TAXI RANK KHOMO-EA-HLABA (Origin), KLOOF MINE TAXI RANK (Destination) -GWRDMGWTS0536(1000141001GX00050384)FROM BEKKERSDAL MAIN RANK, LOAD, TURN LEFT INTO KHOMO-EA-HLABA STREET, PROCEED AND TURN LEFT INTO R28, TURN RIGHT INTO N12, THEN TURN LEFT INTO ROAD PASSING GLENHARVIE, THEN TURN LEFT INTO PRIVATE ROAD LEADING STRAIGHT TO KLOOF MINE TAXI RANK, DROP OFF AND LOAD AND RETURN BACK SAME ROUTE
- 7.1.1.6. BEKKERSDAL MAIN TAXI RANK KHOMO-EA-HLABA (Origin), CARLETONVILLE MAIN TAXI RANK (Destination) -GPWRDMGWTS0535(10001410000M10050385)FROM BEKKERSDAL MAIN RANK, LOAD, TURN LEFT INTO KHOMO-EA-HLABA STREET, PROCEED AND TURN LEFT INTO R28, PROCEED TILL FOUR-WAY STOP (JHB-POTCH), TURN RIGHT INTO N12 WEST, PROCEED AND TURN RIGHT INTO R501, PROCEED UNTIL FOUR-WAY STOP, TURN RIGHT INTO ADNEW STREET, PROCEED OVER RAILWAY LINE INTO AGATE STREET, PROCEED ACROSS ANNAN ROAD, PROCEED INTO ONXY AVENUE, THEN TURN LEFT INTO CARLETONVILLE TAXI RANK, DROP OFF AND LOAD AND BACK THE SAME ROUTE
- 7.1.1.7. BEKKERSDAL MAIN TAXI RANK KHOMO-EA-HLABA (Origin), LIBANON MINE TAXI RANK (Destination) -GPWRDMGWTS0534(1000141001GZ00050383)FROM BEKEKRSDAL MAIN RANK, LOAD, TURN LEFT INTO KHOMO-EA-HLABA STREET, PROCEED AND TURN LEFT INTO R28, TURN RIGHT INTO VANDERBIJL STREET, TURN LEFT AND PROCEED OVER RAILWAY LINE, TURN RIGHT INTO BRIDGES STREET, THEN PROCEED STRAIGHT TO LIBANON MINE TAXI RANK, DROP OFF AND LOAD RETURN USING SAME ROUTE BACK TO BEKKERSDAL
- 7.1.1.8. BEKKERSDAL MAIN TAXI RANK KHOMO-EA-HLABA (Origin), ELISBURG MINE TAXI RANK (Destination) -GPWRDMGWTS0537(1000141001GW00050386)FROM BEKKERSDAL MAIN RANK, LOAD, TURN LEFT INTO KHOMO-EA-HLABA STREET, PROCEED AND TURN LEFT INTO R28,TURN RIGHT INTO N12, PROCEED STRAIGHT UNTIL TURNING RIGHT INTO ROAD PASSING HILLSHAVEN, TURN LEFT INTO ROAD LEADING TO ELISBURG MINE TAXI RANK, DROP OFF AND LOAD AND RETURN BACK TO BEKKERSDAL PASS WESTONARIA
- 7.1.1.9. BEKKERSDAL MAIN TAXI RANK KHOMO-EA-HLABA (Origin), ELISBURG MINE TAXI RANK (Destination) -GPWRDMGWTS0518(1000141001GW00050379)FROM BEKKERSDAL MAIN RANK INTO KHOMO-EA-HLABA STREET, LOAD; PROCEED TO R28 ROAD, TURN LEFT INTO R28, THEN PROCEED STRAIGHT AND CROSS THE FOUR WAY STOP, DROP OFF AND PICK UP, THEN TURN RIGHT INTO A ROAD WHICH PASSES HILLSHAVEN, THEN TURN LEFT INTO A ROAD LEADING TOWARD THE MINE AND TURN LEFT INTO A PRIVATE MINE ROAD LEADING TO ELISBURG MINE RANK AND RETURN THE SAME ROUTE
- 7.1.1.1 BEKKERSDAL MAIN TAXI RANK KHOMO-EA-HLABA (Origin), LERATON HOSPITAL TAXI RANK (Destination) -GPWRDMGWTS0531(1000141001H910050388)FROM BEKKERSDAL MAIN RANK, LOAD, TURN LEFT INTO KHOMO-EA-HLABA STREET, TURN LEFT INTO PANYA-PANYA STREET, PROCEED TO THE NORTH WEST EXIT,

TURN RIGHT INTO THE ROAD BETWEEN R28 & R558, THEN STRAIGHT AND TURN LEFT INTO R559. THEN STRAIGHT AND PASS A FOURWAY STOP, AND LEFT INTO LERATONG HOSPITAL MAIN TAXI RANK, DROP OFF AND LOAD. AND RETURN SAME ROUTE

- 7.1.1.1 BEKKERSDAL MAIN TAXI RANK KHOMO-EA-HLABA (Origin), VENTERSPOST AND TOWNSHIP PICK UP POINT NEXT TO POST OFFICE (Destination) - GPWRDMGWTS0532(1000141001H100050387)FROM BEKKERSDAL MAIN RANK, LOAD, TURN LEFT INTO KHOMO-EA-HLABA STREET, PROCEED STRAIGHT AND PASS THE R28, TURN RIGHT INTO A ROAD LEADING TO VENTERSPOST, PROCEED AND DROP OFF AT STOP SIGN, TURN RIGHT INTO VENTERSPOST PRIVATE ROAD, PROCEED AND ENTER VENTERSPOST TOWNSHIP TEMPORARY TAXI RANK NEXT TO POST OFFICE, DROP OFF AND LOAD. RETURN BACK THE SAME ROUTE
- 7.1.1.1 BEKKERSDAL MAIN TAXI RANK KHOMO-EA-HLABA (Origin), COOKE 1, 2,3 & DOORNKOP MINE TAXI RANK (Destination) - GPWRDMGWTS0530(1000141001HA10050389)FROM BEKKERSDAL MAIN RANK, LOAD, TURN LEFT INTO KHOMO-EA-HLABA STREET, TURN LEFT INTO PANYA-PANYA STREET, THEN PROCEED TOWARDS THE NORTH-WEST, EXIT INTO THE ROAD BETWEEN R28 & R559, THEN TURN RIGHT INTO COOKE 2 MINE RANK, DROP OFF AND LOAD, PROCEED TO COOKE 3 MINE RANK, DROP OFF AND LOAD, PROCEED TO COOKE 1 MINE RANK, DROP OFF AND LOAD, RETURN BACK TO R559, PROCEED AND TURN LEFT INTO R558, PROCEED AND RETURN THE SAME ROUTE TO BEKKERSDAL
- 7.1.1.1 BEKKERSDAL MAIN TAXI RANK KHOMO-EA-HLABA (Origin), LENASIA & BARA MAIN TAXI RANK (STATRADE ROUTE MALL) (Destination) - GPWRDMGWTS0521(1000141001H200050390)FROM BEKKERSDAL MAIN RANK, RIGHT INTO KHOMO-EA-HLABA STREET, LOAD, THEN TURN LEFT INTO R28, THEN TURN LEFT INTO N12 LEADING TO JOHANNESBURG, THEN TURN RIGHT INTO R558 LEADING TO LENASIA, THEN TURN LEFT AND PROCEED OVER THE RAILWAY CROSSING, PROCEED TO MAIN RANK TRADE ROUTE MALL, DROP OFF, THEN BACK TO N12 LEADING TO JOHANNESBURG, THEN TURN LEFT INTO OLD POTCHEFSTROOM ROAD, STRAIGHT, PASS PROTEA GARDENS MALL, DROP OFF, PROCEED TO MOROKA POLICE STATION, DROP OFF ALONG THE ROAD, PROCEED TO PIMVILLE, DROP OFF, PROCEED TO BARAGWANATH TAXI RANK, DROP OFF AND LOAD AND RETURN THE SAME ROUTE.
- 7.1.1.1 BEKKERSDAL MAIN TAXI RANK KHOMO-EA-HLABA (Origin), WESTONARIA MAIN TAXI RANK (EDWARD STREET) (Destination) - GPWRDMGWTS0505(1000141001GU00050392)FROM BEKKERSDAL MAIN TAXI RANK, LOAD, TURN RIGHT INTO KHOMO-EA-HLABA STREET, PROCEED AND TURN LEFT INTO R28, PROCEED AND TURN RIGHT INTO VAN DER BEIJL STREET. DROP OFF AND PICK UP, PROCEED TO GRINAKER, DROP OFF AND PICK UP, THEN TURN LEFT TO RAILWAY CROSSING, THEN TURN RIGHT INTO INDUSTRIAL AREA INTO DARFCALL STREET, PROCEED AND TURN LEFT INTO EDWARD AVENUE, PROCEED AND TURN RIGHT INTO THE WESTONARIA EDWARD STREET TAXI RANK. DROP OFF AND LOAD.

RETURN THE SAM EROUTE

ALTERNATIVELY: FROM R28, DROP OFF AT REAKAGA ROAD, PROCEED AND TURN BACK INTO EDWARD STREET, PROCEED ON EDWARD AND DROP OFF ALONG THE ROAD, PROCEED UNTIL YOU EBTER THE WESTONARION EDWARD STREET TAXI RANK

RETURN: TURN RIGHT INTO FORBES STREET, TURN LEFT INTO BOTHA STREET, TURN RIGHT INTO EDWARD STREET, AND PROCEED THROUGH THE SAME ROUTE TO BEKKERSDAL MAIN TAXI RANK.

- 7.1.1.1 BEKKERSDAL MAIN TAXI RANK KHOMO-EA-HLABA (Origin), WESTERN AREAS MINE MAIN TAXI RANK (Destination) - GPWRDMGWTS0517(1000141001GV00050391)FROM BEKKERSDAL MAIN RANK KHOMO-EA-HLABA STREET, LOAD,TURN LEFT INTO R28 PROCEED, PROCEED PAST SIMUNYE SETTLEMENT, PROCEED TO FOUR WAY STOP, DROP OFF AND LOAD THEN TURN LEFT INTO N12, THEN TURN RIGHT INTO A PRIVATE ROAD LEADING STRAIGHT TO WESTERN AREAS MINE TAXI RANK, DROP OFF AND LOAD AND RETURN THE SAME ROUTE
- 7.1.1.1 BEKKERSDAL MAIN TAXI RANK KHOMO-EA-HLABA (Origin), JOHANNESBURG WANDERES MAIN RANK (Destination) - GPWRDMGWTS0524(1000141001H600050394)FROM BEKKERSDAL TAXI RANK, LOAD, PROCEED INTO KHOMO-EA-HLABA STREET, PROCEED PASS BEKKERSDAL WEST CLINIC UNTIL STOP SIGN, TURN RIGHT INTO R28. AT THE FOUR-WAY STOP, TURN LEFT INTO N12, PROCEED PASS ZUURBEKOM GARAGE, DROP OFF AND PICK UP, PROCEED TO LENZ N12 ROBOT, DROP OFF ALONG THE ROAD, PROCEED PASS THE SOWETO TURN-OFF, PROCEED ON N12, TURN LEFT INTO M2 EAST AND THEN TURN INTO RISSIK STREET. TURN RIGHT INTO BREE STREET AND THEN TURN LEFT INTO WANDERERS STREET, PROCEED AND ENTER WANDERES TAXI RANK. DROP OFF AND LOAD AND BACK THE SAME ROUTE.
- 7.1.1.1 BEKKERSDAL MAIN TAXI RANK KHOMO-EA-HLABA (Origin), CARLETONVILLE MAIN TAXI RANK (Destination) -

GPWRDMGWTS0529(10001410000M10050393)FROM BEKKERSDAL TAXI RANK ON KHOMO-EA-HLABA STREET, LOAD, TURN LEFT INTO R28, PROCEED PAST SIMUNYE SETTLEMENT UNTIL FOURWAY STOP (JOHANNESBURG-POTCHEFSTROOM). TURN RIGHT INTO N12 WEST, PROCEED AND TURN RIGHT INTO R501, PROCEED TO COROBRICK, DROP OFF, PROCEED TO EAST-DRIEFONTEIN ROAD, DROP OFF, PROCEED TO WEST-DRIEFONTEIN ROAD, DROP OFF, PROCEED TO FOURWAY STOP, TURN RIGHT INTO AGNEW ROAD, PROCEED OVER RAILWAY LINE INTO AGATE STREET, PROCEED PASS ANNAN ROAD, THEN TURN INTO ONXY AVENUE, AND THEN TURN LEFT INTO CARLETONVILLE TAXI RANK, DROP OFF AND LOAD AND BACK THE SAME ROUTE

- 7.1.1.1 BEKKERSDAL MAIN TAXI RANK KHOMO-EA-HLABA (Origin), MACHAENENG TAXI RANK (Destination) -GPWRDMGWTS0547(1000141001H800050395)FROM BEKKERSDAL TAXI RANK, LOAD, TURN LEFT INTO KHOMO-EA-HLABA STREET, PROCEED AND TURN LEFT INTO R28 TO VEREENIGING, PROCEED AND PASS THE JHB-POTCH FOUR-WAY STOP. PROCEED ON R28 AND TURN LEFT INTO GOLDEN HIGHWAY, AND TURN RIGHT INTO EVATON. COLLECT HAWKERS FROM THE FOLLOWING ADDRESS – 293 AVENDAL RD, 276 BATES ROAD, 293 WEST ROAD, 380 AVONDAL ROAD, 277 AVONDAL RD BACK THE SAME ROUTE
- 7.1.1.1 WESTONARIA MAIN TAXI RANK (FORGES STREET) (Origin), RANDFONTEIN STATION MAIN TAXI RANK (Destination) - GPWRDMGWTS0501(1001GT1001G110050397)FROM WESTONARIA FORBES STREET MAIN TAXI RANK, LOAD, PROCEED INTO FORBES STREET, PROCEED INTO BOTHA STREET, PROCEED TO EDWARD STREET, PROCEED INTO R28, DROP-OFF AND LOAD NEXT TO SEGAETSHO ROAD, PROCEED TO NGQONYELA STREET, DROP -OFF AND PICK UP, PROCEED TO FOUR WAYS STOP, DROP OFF, PROCEED TO RANDFONTEIN MAIN REEF ROAD AND THEN TURN LEFT INTO TWEEDE STREET, TURN RIGHT INTO VILLAGE STREET, DROP OFF, PROCEED TO SUTHERLAND STREET, TURN RIGHT INTO RANDFONTEIN STATION MAIN TAXI RANK, DROP OFF AND LOAD. RETURN THE SAME ROUTE
- 7.1.1.2 WESTONARIA MAIN TAXI RANK (DAVIES STREET) (Origin), LEEUDOORN MINE TAXI RANK (Destination) -GPWRDMGWTS0512(1000VO1001GY00050399)FROM WESTONARIA DAVIES STREET MAIN RANK, LOAD, TURN LEFT INTO PRESIDENT STEIN STREET, PROCEED AND TURN RIGHT INTO VAN BIEBEEK STREET, TURN RIGHT INTO JAN BLIGNAUT ROAD, PROCEED AND JOIN N12 LEADING TO POTCEFSTROOM, THEN TURN LEFT INTO A PRIVATE ROAD, DROP OFF AND LOAD, PROCEED PASS GLENHARVIE, THEN TURN RIGHT INTO A PRIVATE ROAD LEADING TO LEEUDORN MINE TAXI RANK, DROP OFF AND LOAD AND RETURN THE SAME ROUTE
- 7.1.1.2 BEKKERSDAL MAIN TAXI RANK KHOMO-EA-HLABA (Origin), RANDFONTEIN STATION MAIN TAXI RANK (Destination) - GPWRDMGWTS0525(1000141001G110050398)FROM KHOMO-EA-HLABA STREET, LOAD, TURN RIGHT INTO R28 TO RANDFONTEIN, PROCEED TO PELZVALLEY ROAD, DROP OFF AND PICK UP ALONG THE ROAD, PROCEED TO SEGAETSHO ROAD, DROP OFF AND PICK UP, PROCEED TO NGQONYELA STREET, DROP OFF AND PICK UP, PROCEED TO FOUR WAY STOP, DROP OFF, PROCEED TO RANDFONTEIN MAIN REEF ROAD, TURN LEFT INTO TWEEDE STREET, AND TURN RIGHT INTO VILLAGE STREET, DROP OFF, PROCEED TO SUTHERLAND STREET, TURN LEFT AND ENTER RANDFONTEIN STATION MAIN TAXI RANK, DROP OFF AND LOAD AND RETURN SAME ROUTE.
- 7.1.1.2 BEKKERSDAL MAIN TAXI RANK KHOMO-EA-HLABA (Origin), WESTERN AREAS MINE MAIN TAXI RANK (Destination) - GPWRDMGWTS0538(1000VO1001GV00050401)FROM BEKKERSDAL MAIN TAXI RANK, LOAD, TURN LEFT INTO KHOMO-EA-HLABA STREET, TURN LEFT INTO R28, PROCEED PAST SIMUNYE SETTLEMENT, TURN LEFT INTO N12, THEN TURN RIGHT INTO PRIVATE ROAD LEADING TO WESTERN AREAS MINE TAXI RANK, DROP OFF AND LOAD. AND RETURN THE SAME ROUTE
- 7.1.1.2 WESTONARIA MAIN TAXI RANK (DAVIES STREET) (Origin), LENASIA & BARA STATION MAIN TAXI RANK (TRADE ROUTE MALL) (Destination) GPWRDMGWTS0522(1000VO1001H300050403)FROM WESTONARIA DAVIES STREET RANK, LOAD, PROCEED INTO PRESIDENT STREET, PROCEED INTO VAN RIEBEECK STREET, PROCEED INTO NEPUTUNUS STREET, TURN RIGHT INTO R28, THEN LEFT INTO N12, PROCEED TO ZUURBEKOM GARAGE, DROP OFF AND LOAD, PROCEED INTO R558, LEADING TO LENASIA, PROCEED OVER THE RAILWAY CROSSING, PROCEED TO TRADE ROUTE MALL MAIN RANK, DROP OFF BACK, RETURN BACK TO N12 LEADING TO JOHANNESBURG, THEN TURN LEFT INTO OLD POTCHEFSTROOM ROAD, PROCEED TO PROTEA GARDEN MALL, DROP OFF, PROCEED TO MOROKA POLICE STATION, DROP OFF ALONG THE ROAD, PROCEED TO BARAGWANATH TAXI RANK, DROP OFF AND LOAD. AND RETURN THE SAME ROUTE
- 7.1.1.2 WESTONARIA MAIN TAXI RANK (DAVIES STREET) (Origin), ELISBURG MINE TAXI RANK (Destination) -GPWRDMGWTS0509(1000VO1001GW00050402)FROM WESTONARIA DAVIES STREET RANK, LOAD, PROCEED INTO PRESIDENT STREET, PROCEED INTO VAN RIEBEECK STREET, PROCEED INTO NEPTUNUS STREET.

THEN TURN RIGHT INTO R28, PROCEED PASS FOUR WAY STOP, DROP OFF AND PICK UP ALONG R28, PROCEED INTO R28 ROAD LEADING TO VEREENIGING, THEN TURN RIGHT INTO A PRIVATE ROAD PASSING HILLSHAVEN, DROP OFF AND PICK UP, THEN PROCEED INTO D1520 ROAD, TURN LEFT INTO A PRIVATE ROAD LEADING TO ELISBURG MINE TAXI RANK. DROP OFF AND LOAD AND RETURN THE SAME ROUTE.

- 7.1.1.2 WESTONARIA MAIN TAXI RANK (DAVIES STREET) (Origin), POORTJIE MAIN TAXI RANK (Destination) -GPWRDMGWTS0515(1000VO1001H000050400)FROM WESTONARIA DAVIES STREET RANK, LOAD, PROCEED INTO PRESIDENT STREET, PROCEED INTO NEPTUNUS STREET, THEN TURN RIGHT INTO R28, PROCEED PASS FOUR WAY STOP, ALONG R28 DROP OFF, PROCEED TO ENGEN GARAGE DROP OFF AND PICK UP, PROCEED TO JACHFONTEIN, DROP OFF AND PICK UP, PROCEED AND TURN LEFT INTO A ROAD LEADING TO POORTJIE MAIN RANK, DROP OFF AND LOAD AND RETURN THE SAME ROUTE
- 7.1.1.2 WESTONARIA MAIN TAXI RANK (DAVIES STREET) (Origin), VENTERSPOST AND TOWNSHIP PICK UP POINT NEXT TO POST OFFICE (Destination) - GPWRDMGWTS0520(1001GU1001H100050406)FROM WESTONARIA FORBES RANK, LOAD, TURN LEFT INTO FORBES STREET, THEN LEFT INTO CONDRINGTON STREET, THEN RIGHT OVER THE RAILWAY CROSSING, PROCEED AND TURN LEFT INTO VANDERBIJL STREET, PROCEED STRAIGHT TO VENTERPOST MINE, DROP OFF AND LOAD, THEN PROCEED TO VENTERPOST TOWNSHIP, DROP OFF AND LOAD. AND RETURN THE SAME ROUTE.
- 7.1.1.2 WESTONARIA MAIN TAXI RANK (EDWARD STREET) (Origin), COOKE 3 MINE TAXI RANK (Destination) -GPWRDMGWTS0527(1001GU1001HB10050405)FROM WESTONARIA EDWARD STREET MAIN TAXI RANK, LOAD, TURN RIGHT FORBES STREET, PROCEED AND TURN LEFT INTO VAN REEBIEK STREET, TURN LEFT INTO NEPTUNUS STREET, TURN RIGHT INTO R28, TURN LEFT INTO N12, PROCEED PASS SIMUNYE EXT 4, TURN LEFT INTO COOK SECTION PRIVATE RD, PROCEED ACROSS RAILWAY LINE, PROCEED AND ENTER COOK 3 MINE TAXI RANK, DROP OFF AND LOAD. RETURN THE SAME ROUTE
- 7.1.1.2 WESTONARIA MAIN TAXI RANK (DAVIES STREET) (Origin), KLOOF MINE TAXI RANK (Destination) -GPWRDMGWTS0510(1000VO1001GX00050404)FROM WESTONARIA DAVIES STREET TAXI RANK, LOAD, TURN LEFT INTO PRESIDENT STYN STREET, TURN RIGHT INTO VAN RIEBEECK STREET, TURN RIGHT INTO JAN BLIGNAUT STREET, THEN TURN RIGHT INTO N12 LEADING TO POTCHEFSTROOM, THEN TURN LEFT INTO A PRIVATE ROAD, DROP OFF AND PICK UP, TURN LEFT INTO BURNSKLOOF DRIVE, DROP OFF NEXT TO TOTAL GARAGE, PROCEED AND TURN LEFT INTO WATERKLOOF STREET, PROCEED PASS FOURWAY STOP, TURN RIGHT INTO BLOMSKLOOF DRIVE, PROCEED AND DROP OFF, AND PICK UP AT SPAR, PROCEED AND TURN RIGHT INTO DE VILLIERSKLOOF STREET, DROP OFF, PROCEED AND TURN LEFT INTO PROTEA AVENUE, DROP OFF, TURN BACK AT PINE STREET AND RETURN ALONG PROTEA AVENUE, TURN LEFT INTO GLENHARVIE ROAD, PROCEED PASS KLOOF MINE MAIN OFFICES, PROCEED AND TURN LEFT NEXT TO THE KLOOF OLD POST OFFICES, PROCEED AND TURN RIGHT INTO THE MINE MAIN GATE, PROCEED INTO THE MINE TAXI RANK, DROP OFF AND LOAD.RETURN THE SAME ROUTE
- 7.1.1.2 WESTONARIA MAIN TAXI RANK (DAVIES STREET) (Origin), LIBANON MINE TAXI RANK (Destination) -GPWRDMGWTS0514(1000VO1001GZ00051614)FROM WESTONARIA DAVIES STREET TAXI RANK, LOAD, TURN LEFT INTO PRESIDENT STYN STREET, TURN RIGHT INTO BOTHA STREET WHICH JOINS BRIDGES STREET, THEN PROCEED STRAIGHT TO LIBANON MINE TAXI RANK. DROP OFF AND LOAD. AND RETURN THE SAME ROUTE
- 7.1.1.3 BEKKERSDAL MAIN TAXI RANK KHOMO-EA-HLABA (Origin), LEEUDOORN MINE TAXI RANK (Destination) -GPWRDMGWTS0511(1001H51001GY00051613)FROM BEKKERSDAL MAIN TAXI RANK, LOAD, TURN RIGHT INTO KHOMO-EA-HLABA STREET, PROCEED TO R28 ROAD, TURN LEFT INTO R28, THEN TURN RIGHT INTO N12, LEADING TO POTCHEFSTROOM, THEN TURN LEFT INTO A PRIVATE ROAD, DROP OFF AND LOAD, PROCEED PASS GLENHARVIE, THEN TURN RIGHT INTO A PRIVATE ROAD LEADING TO LEEUDORN MINE TAXI RANK DROP OFF AND LOAD AND RETURN THE SAME ROUTE.
- 7.1.1.3 WESTONARIA MAIN TAXI RANK (DAVIES STREET) (Origin), RANDFONTEIN STATION MAIN TAXI RANK (Destination) - GPWRDMGWTS0526(1001GT1001G110050407)FROM FORBES STREET TAXI RANK, LOAD, PROCEED INTO FORBES STREET, PROCEED INTO BOTHA STREET, PROCEED UP TO EDWARDS STREET, TURN RIGHT INTO R28, PROCEED TO PEZVALLEY ROAD, DROP OFF, PROCEED TO SEGAETSHO ROAD DROP OFF, PROCEED TO NGQONYELA STREET, DROP OFF, PROCEED TO FOUR-WAY STOP, DROP OFF, PROCEED TO MAIN REEF ROAD IN RANDFONTEIN, TURN LEFT INTO TWEEDE STREET, TURN RIGHT INTO VILLAGE STREET, DROP OFF, PROCEED TO SUTHERLAND STREET, TURN LEFT INTO RANDFONTEIN STATION TAXI RANK, DROP OFF AND LOAD AND RETURN THE SAME ROUTE.
- 7.1.1.3 BEKKERSDAL MAIN TAXI RANK KHOMO-EA-HLABA (Origin), POORTJIE MAIN TAXI RANK (Destination) -GWRDMGWTS0539(1001H51001H000050377)FROM BEKKERSDAL KHOMO-EA-HLABA TAXI RANK, LOAD, TURN 23

LEFT INTO KHOMO-EA-HLABA STREET, PROCEED AND TURN LEFT INTO R28, PROCEED PASS FOURWAY STOP (JHB-POTCH), PROCEED ON R28 AND ENTER POORTJIE MAIN TAXI RANK, DROP OFF AND LOAD AND BACK USING SAME ROUTE TO BEKKERSDAL VIA WESTONARIA

- 7.1.1.3 BEKKERSDAL MAIN TAXI RANK KHOMO-EA-HLABA (Origin), KLOOF MINE TAXI RANK (Destination) -GPWRDMGWTS0519(1001H51001GX00050378)FROM BEKKERSDAL MAIN RANK INTO KHOMO-EA-HLABA STREET, LOAD, TURN LEFT INTO R28, PROCEED PAST SIMUNYE SETTLEMENT INTO FOURWAY STOP, THEN TURN RIGHT INTO N12, PROCEED TILL PROTEA, DROP OFF AND LOAD ALONG THE ROAD, PROCEED TILL LIBANON PRIVATE ROAD, DROP OFF AND PICK UP ALONG THE ROAD, PROCEED AND TURN LEFT INTO GLENHARVIE PRIVATE ROAD, PROCEED AND TURN LEFT INTO BARNSKLOOF DRIVE, DROP OFF AND PICK UP NEXT TO TOTAL GARAGE, PROCEED AND DROP OFF ALONG THE ROAD TILL STOP SIGN, THEN TURN LEFT INTO WATERSKLOOF STREET, PROCEED PASSING FOUR-WAY STOP, TURN RIGHT INTO BLOMSKLOOF STREET, DROP OFF AND PICK UP AT SPAR, PROCEED AND TURN RIGHT INTO DEVILLIERS KLOOF STREET, DROP OFF AND PICK UP TILL T-JUNCTION, TURN LEFT INTO PROTEA STREET, PROCEED AND DROP OFF/PICK UP TILL PINE STREET AND RETURN THE SAME ROUTE, TURN LEFT INTO GLENHARVIE/KLOOF PRIVATE ROAD, PROCEED PASS KLOOF MINE OFFICES, DROP OFF AND PICK UP ALONG THE ROAD, PROCEED TO THREE WAY STOP AND TURN LEFT INTO KLOOF MINE TAXI RANK, DROP OFF AND LOAD AND BACK THE SAME ROUTE.
- 7.1.1.3 WESTONARIA MAIN TAXI RANK (DAVIES STREET) (Origin), CARLETONVILLE MAIN TAXI RANK (Destination) -GPWRDMGWTS0528(1000VO10000M10051617)FROM DAVIES STREET TAXI RANK, LOAD, PROCEED INTO ALLEN STREET, TURN RIGHT INTO BOTHA STREET, TURN LEFT INTO LIBANON GOLD MINE PRIVATE ROAD, THEN TURN RIGHT INTO N12 (JOHANNESBURG-POTCHEFSTROOM ROAD), THEN TURN RIGHT INTO R501, PROCEED PASS COROBRICK, DROP OFF, PROCEED TO EAST-DRIEFONTEIN ROAD, DROP OFF, PROCEED TO WEST-DRIEFONTEIN ROAD, DROP OFF, PROCEED TO FOUR WAY STOP, TURN INTO AGNEW STREET, PROCEED OVER RAILWAY LINE INTO AGATE STREET,PROCEED PASS ANNAN ROAD, THEN TURN INTO ONYX AVENUE, THEN TURN LEFT INTO CARLETONVILLE TAXI RANK, DROP OFF AND LOAD. AND BACK SAME ROUTE.
- 1) AOGPGP0110154 2) RM PHALATSE 5410235301088
 3) 678 KGOMO YA HLABA STREET, BEKKERSDAL LOCATION, WESTONARIA, 1779 GREATER WESTONARIA, 1779 GREATER

 4) not available
 New OL
 5) 1 x 14 (Seating)

 6)
 Gazette Number:
 WR30 (18 Apr 2012)
- 7.1.) Proposed List of Routes
- 7.1.1.) Minibus taxi-type service
- 7.1.1.1. WESTONARIA MAIN TAXI RANK (DAVIES STREET) (Origin), CARLETONVILLE MAIN TAXI RANK (Destination) -GPWRDMGWTS0528(1000VO10000M10051617)FROM DAVIES STREET TAXI RANK, LOAD, PROCEED INTO ALLEN STREET, TURN RIGHT INTO BOTHA STREET, TURN LEFT INTO LIBANON GOLD MINE PRIVATE ROAD, THEN TURN RIGHT INTO N12 (JOHANNESBURG-POTCHEFSTROOM ROAD), THEN TURN RIGHT INTO R501, PROCEED PASS COROBRICK, DROP OFF, PROCEED TO EAST-DRIEFONTEIN ROAD, DROP OFF, PROCEED TO WEST-DRIEFONTEIN ROAD, DROP OFF, PROCEED TO FOUR WAY STOP, TURN INTO AGNEW STREET, PROCEED OVER RAILWAY LINE INTO AGATE STREET,PROCEED PASS ANNAN ROAD, THEN TURN INTO ONYX AVENUE, THEN TURN LEFT INTO CARLETONVILLE TAXI RANK, DROP OFF AND LOAD. AND BACK SAME ROUTE.
- 7.1.1.2. BEKKERSDAL MAIN TAXI RANK KHOMO-EA-HLABA (Origin), POORTJIE MAIN TAXI RANK (Destination) -GWRDMGWTS0539(1001H51001H000050377)FROM BEKKERSDAL KHOMO-EA-HLABA TAXI RANK, LOAD, TURN LEFT INTO KHOMO-EA-HLABA STREET, PROCEED AND TURN LEFT INTO R28, PROCEED PASS FOURWAY STOP (JHB-POTCH), PROCEED ON R28 AND ENTER POORTJIE MAIN TAXI RANK, DROP OFF AND LOAD AND BACK USING SAME ROUTE TO BEKKERSDAL VIA WESTONARIA
- 7.1.1.3. BEKKERSDAL MAIN TAXI RANK KHOMO-EA-HLABA (Origin), KLOOF MINE TAXI RANK (Destination) -GPWRDMGWTS0519(1001H51001GX00050378)FROM BEKKERSDAL MAIN RANK INTO KHOMO-EA-HLABA STREET, LOAD, TURN LEFT INTO R28, PROCEED PAST SIMUNYE SETTLEMENT INTO FOURWAY STOP, THEN TURN RIGHT INTO N12, PROCEED TILL PROTEA, DROP OFF AND LOAD ALONG THE ROAD, PROCEED TILL LIBANON PRIVATE ROAD, DROP OFF AND PICK UP ALONG THE ROAD, PROCEED AND TURN LEFT INTO GLENHARVIE PRIVATE ROAD, PROCEED AND TURN LEFT INTO BARNSKLOOF DRIVE, DROP OFF AND PICK UP NEXT TO TOTAL GARAGE, PROCEED AND DROP OFF ALONG THE ROAD TILL STOP SIGN, THEN TURN LEFT INTO WATERSKLOOF STREET, PROCEED PASSING FOUR-WAY STOP, TURN RIGHT INTO BLOMSKLOOF STREET, DROP OFF AND PICK UP AT SPAR, PROCEED AND TURN RIGHT INTO DEVILLIERS KLOOF STREET,

DROP OFF AND PICK UP TILL T-JUNCTION, TURN LEFT INTO PROTEA STREET, PROCEED AND DROP OFF/PICK UP TILL PINE STREET AND RETURN THE SAME ROUTE, TURN LEFT INTO GLENHARVIE/KLOOF PRIVATE ROAD, PROCEED PASS KLOOF MINE OFFICES, DROP OFF AND PICK UP ALONG THE ROAD, PROCEED TO THREE WAY STOP AND TURN LEFT INTO KLOOF MINE TAXI RANK, DROP OFF AND LOAD AND BACK THE SAME ROUTE.

- 7.1.1.4. BEKKERSDAL MAIN TAXI RANK KHOMO-EA-HLABA (Origin), ELISBURG MINE TAXI RANK (Destination) -GPWRDMGWTS0518(1000141001GW00050379)FROM BEKKERSDAL MAIN RANK INTO KHOMO-EA-HLABA STREET, LOAD; PROCEED TO R28 ROAD, TURN LEFT INTO R28, THEN PROCEED STRAIGHT AND CROSS THE FOUR WAY STOP, DROP OFF AND PICK UP, THEN TURN RIGHT INTO A ROAD WHICH PASSES HILLSHAVEN, THEN TURN LEFT INTO A ROAD LEADING TOWARD THE MINE AND TURN LEFT INTO A PRIVATE MINE ROAD LEADING TO ELISBURG MINE RANK AND RETURN THE SAME ROUTE
- 7.1.1.5. BEKKERSDAL MAIN TAXI RANK KHOMO-EA-HLABA (Origin), LEEUDOORN MINE TAXI RANK (Destination) -GPWRDMGWTS0511(1001H51001GY00051613)FROM BEKKERSDAL MAIN TAXI RANK, LOAD, TURN RIGHT INTO KHOMO-EA-HLABA STREET, PROCEED TO R28 ROAD, TURN LEFT INTO R28, THEN TURN RIGHT INTO N12, LEADING TO POTCHEFSTROOM, THEN TURN LEFT INTO A PRIVATE ROAD, DROP OFF AND LOAD, PROCEED PASS GLENHARVIE, THEN TURN RIGHT INTO A PRIVATE ROAD LEADING TO LEEUDORN MINE TAXI RANK DROP OFF AND LOAD AND RETURN THE SAME ROUTE.
- 7.1.1.6. WESTONARIA MAIN TAXI RANK (DAVIES STREET) (Origin), RANDFONTEIN STATION MAIN TAXI RANK (Destination) - GPWRDMGWTS0526(1001GT1001G110050407)FROM FORBES STREET TAXI RANK, LOAD, PROCEED INTO FORBES STREET, PROCEED INTO BOTHA STREET, PROCEED UP TO EDWARDS STREET, TURN RIGHT INTO R28, PROCEED TO PEZVALLEY ROAD, DROP OFF, PROCEED TO SEGAETSHO ROAD DROP OFF, PROCEED TO NGQONYELA STREET, DROP OFF, PROCEED TO FOUR-WAY STOP, DROP OFF, PROCEED TO MAIN REEF ROAD IN RANDFONTEIN, TURN LEFT INTO TWEEDE STREET, TURN RIGHT INTO VILLAGE STREET, DROP OFF, PROCEED TO SUTHERLAND STREET, TURN LEFT INTO RANDFONTEIN STATION TAXI RANK, DROP OFF AND LOAD AND RETURN THE SAME ROUTE.
- 7.1.1.7. WESTONARIA MAIN TAXI RANK (DAVIES STREET) (Origin), LIBANON MINE TAXI RANK (Destination) -GPWRDMGWTS0514(1000VO1001GZ00051614)FROM WESTONARIA DAVIES STREET TAXI RANK, LOAD, TURN LEFT INTO PRESIDENT STYN STREET, TURN RIGHT INTO BOTHA STREET WHICH JOINS BRIDGES STREET, THEN PROCEED STRAIGHT TO LIBANON MINE TAXI RANK. DROP OFF AND LOAD. AND RETURN THE SAME ROUTE
- 7.1.1.8. WESTONARIA MAIN TAXI RANK (DAVIES STREET) (Origin), KLOOF MINE TAXI RANK (Destination) -GPWRDMGWTS0510(1000VO1001GX00050404)FROM WESTONARIA DAVIES STREET TAXI RANK, LOAD, TURN LEFT INTO PRESIDENT STYN STREET, TURN RIGHT INTO VAN RIEBEECK STREET, TURN RIGHT INTO JAN BLIGNAUT STREET, THEN TURN RIGHT INTO N12 LEADING TO POTCHEFSTROOM, THEN TURN LEFT INTO A PRIVATE ROAD, DROP OFF AND PICK UP, TURN LEFT INTO BURNSKLOOF DRIVE, DROP OFF NEXT TO TOTAL GARAGE, PROCEED AND TURN LEFT INTO WATERKLOOF STREET, PROCEED PASS FOURWAY STOP, TURN RIGHT INTO BLOMSKLOOF DRIVE, PROCEED AND DROP OFF AND PICK UP AT SPAR, PROCEED AND TURN RIGHT INTO BLOMSKLOOF STREET, DROP OFF, PROCEED AND TURN LEFT INTO PROTEA AVENUE, DROP OFF, TURN BACK AT PINE STREET AND RETURN ALONG PROTEA AVENUE, TURN LEFT INTO GLENHARVIE ROAD, PROCEED PASS KLOOF MINE MAIN OFFICES, PROCEED AND TURN LEFT INTO THE KLOOF OLD POST OFFICES, PROCEED AND TURN RIGHT INTO THE MINE MAIN GATE, PROCEED INTO THE MINE TAXI RANK, DROP OFF AND LOAD.RETURN THE SAME ROUTE
- 7.1.1.9. WESTONARIA MAIN TAXI RANK (DAVIES STREET) (Origin), VENTERSPOST AND TOWNSHIP PICK UP POINT NEXT TO POST OFFICE (Destination) - GPWRDMGWTS0520(1001GU1001H100050406)FROM WESTONARIA FORBES RANK, LOAD, TURN LEFT INTO FORBES STREET, THEN LEFT INTO CONDRINGTON STREET, THEN RIGHT OVER THE RAILWAY CROSSING, PROCEED AND TURN LEFT INTO VANDERBIJL STREET, PROCEED STRAIGHT TO VENTERPOST MINE, DROP OFF AND LOAD, THEN PROCEED TO VENTERPOST TOWNSHIP, DROP OFF AND LOAD. AND RETURN THE SAME ROUTE.
- 7.1.1.1 WESTONARIA MAIN TAXI RANK (EDWARD STREET) (Origin), COOKE 3 MINE TAXI RANK (Destination) -GPWRDMGWTS0527(1001GU1001HB10050405)FROM WESTONARIA EDWARD STREET MAIN TAXI RANK, LOAD, TURN RIGHT FORBES STREET, PROCEED AND TURN LEFT INTO VAN REEBIEK STREET, TURN LEFT INTO NEPTUNUS STREET, TURN RIGHT INTO R28, TURN LEFT INTO N12, PROCEED PASS SIMUNYE EXT 4, TURN LEFT INTO COOK SECTION PRIVATE RD, PROCEED ACROSS RAILWAY LINE, PROCEED AND ENTER COOK 3 MINE TAXI RANK, DROP OFF AND LOAD. RETURN THE SAME ROUTE

- 7.1.1.1 BEKKERSDAL MAIN TAXI RANK KHOMO-EA-HLABA (Origin), WESTERN AREAS MINE MAIN TAXI RANK (Destination) - GPWRDMGWTS0538(1000VO1001GV00050401)FROM BEKKERSDAL MAIN TAXI RANK, LOAD, TURN LEFT INTO KHOMO-EA-HLABA STREET, TURN LEFT INTO R28, PROCEED PAST SIMUNYE SETTLEMENT, TURN LEFT INTO N12, THEN TURN RIGHT INTO PRIVATE ROAD LEADING TO WESTERN AREAS MINE TAXI RANK, DROP OFF AND LOAD. AND RETURN THE SAME ROUTE
- 7.1.1.1 WESTONARIA MAIN TAXI RANK (DAVIES STREET) (Origin), ELISBURG MINE TAXI RANK (Destination) -GPWRDMGWTS0509(1000VO1001GW00050402)FROM WESTONARIA DAVIES STREET RANK, LOAD, PROCEED INTO PRESIDENT STREET, PROCEED INTO VAN RIEBEECK STREET, PROCEED INTO NEPTUNUS STREET, THEN TURN RIGHT INTO R28, PROCEED PASS FOUR WAY STOP, DROP OFF AND PICK UP ALONG R28, PROCEED INTO R28 ROAD LEADING TO VEREENIGING, THEN TURN RIGHT INTO A PRIVATE ROAD PASSING HILLSHAVEN, DROP OFF AND PICK UP, THEN PROCEED INTO D1520 ROAD, TURN LEFT INTO A PRIVATE ROAD LEADING TO ELISBURG MINE TAXI RANK. DROP OFF AND LOAD AND RETURN THE SAME ROUTE.
- 7.1.1.1 WESTONARIA MAIN TAXI RANK (DAVIES STREET) (Origin), LENASIA & BARA STATION MAIN TAXI RANK (TRADE ROUTE MALL) (Destination) GPWRDMGWTS0522(1000VO1001H300050403)FROM WESTONARIA DAVIES STREET RANK, LOAD, PROCEED INTO PRESIDENT STREET, PROCEED INTO VAN RIEBEECK STREET, PROCEED INTO NEPUTUNUS STREET, TURN RIGHT INTO R28, THEN LEFT INTO N12, PROCEED TO ZUURBEKOM GARAGE, DROP OFF AND LOAD, PROCEED INTO R558, LEADING TO LENASIA, PROCEED OVER THE RAILWAY CROSSING, PROCEED TO TRADE ROUTE MALL MAIN RANK, DROP OFF BACK, RETURN BACK TO N12 LEADING TO JOHANNESBURG, THEN TURN LEFT INTO OLD POTCHEFSTROOM ROAD, PROCEED TO PROTEA GARDEN MALL, DROP OFF, PROCEED TO MOROKA POLICE STATION, DROP OFF ALONG THE ROAD, PROCEED TO BARAGWANATH TAXI RANK, DROP OFF AND LOAD. AND RETURN THE SAME ROUTE
- 7.1.1.1 WESTONARIA MAIN TAXI RANK (DAVIES STREET) (Origin), POORTJIE MAIN TAXI RANK (Destination) -GPWRDMGWTS0515(1000VO1001H000050400)FROM WESTONARIA DAVIES STREET RANK, LOAD, PROCEED INTO PRESIDENT STREET, PROCEED INTO NEPTUNUS STREET, THEN TURN RIGHT INTO R28, PROCEED PASS FOUR WAY STOP, ALONG R28 DROP OFF, PROCEED TO ENGEN GARAGE DROP OFF AND PICK UP, PROCEED TO JACHFONTEIN, DROP OFF AND PICK UP, PROCEED AND TURN LEFT INTO A ROAD LEADING TO POORTJIE MAIN RANK, DROP OFF AND LOAD AND RETURN THE SAME ROUTE
- 7.1.1.1 WESTONARIA MAIN TAXI RANK (DAVIES STREET) (Origin), LEEUDOORN MINE TAXI RANK (Destination) -GPWRDMGWTS0512(1000VO1001GY00050399)FROM WESTONARIA DAVIES STREET MAIN RANK, LOAD, TURN LEFT INTO PRESIDENT STEIN STREET, PROCEED AND TURN RIGHT INTO VAN BIEBEEK STREET, TURN RIGHT INTO JAN BLIGNAUT ROAD, PROCEED AND JOIN N12 LEADING TO POTCEFSTROOM, THEN TURN LEFT INTO A PRIVATE ROAD, DROP OFF AND LOAD, PROCEED PASS GLENHARVIE, THEN TURN RIGHT INTO A PRIVATE ROAD LEADING TO LEEUDORN MINE TAXI RANK, DROP OFF AND LOAD AND RETURN THE SAME ROUTE
- 7.1.1.1 BEKKERSDAL MAIN TAXI RANK KHOMO-EA-HLABA (Origin), RANDFONTEIN STATION MAIN TAXI RANK (Destination) - GPWRDMGWTS0525(1000141001G110050398)FROM KHOMO-EA-HLABA STREET, LOAD, TURN RIGHT INTO R28 TO RANDFONTEIN, PROCEED TO PELZVALLEY ROAD, DROP OFF AND PICK UP ALONG THE ROAD, PROCEED TO SEGAETSHO ROAD, DROP OFF AND PICK UP, PROCEED TO NGQONYELA STREET, DROP OFF AND PICK UP, PROCEED TO FOUR WAY STOP, DROP OFF, PROCEED TO RANDFONTEIN MAIN REEF ROAD, TURN LEFT INTO TWEEDE STREET, AND TURN RIGHT INTO VILLAGE STREET, DROP OFF, PROCEED TO SUTHERLAND STREET, TURN LEFT AND ENTER RANDFONTEIN STATION MAIN TAXI RANK, DROP OFF AND LOAD AND RETURN SAME ROUTE.
- 7.1.1.1 WESTONARIA MAIN TAXI RANK (FORGES STREET) (Origin), RANDFONTEIN STATION MAIN TAXI RANK (Destination) - GPWRDMGWTS0501(1001GT1001G110050397)FROM WESTONARIA FORBES STREET MAIN TAXI RANK, LOAD, PROCEED INTO FORBES STREET, PROCEED INTO BOTHA STREET, PROCEED TO EDWARD STREET, PROCEED INTO R28, DROP-OFF AND LOAD NEXT TO SEGAETSHO ROAD, PROCEED TO NGQONYELA STREET, DROP -OFF AND PICK UP, PROCEED TO FOUR WAYS STOP, DROP OFF, PROCEED TO NADFONTEIN MAIN REEF ROAD AND THEN TURN LEFT INTO TWEEDE STREET, TURN RIGHT INTO VILLAGE STREET, DROP OFF, PROCEED TO SUTHERLAND STREET, TURN RIGHT INTO RANDFONTEIN STATION MAIN TAXI RANK, DROP OFF AND LOAD. RETURN THE SAME ROUTE
- 7.1.1.1 BEKKERSDAL MAIN TAXI RANK KHOMO-EA-HLABA (Origin), MACHAENENG TAXI RANK (Destination) -GPWRDMGWTS0547(1000141001H800050395)FROM BEKKERSDAL TAXI RANK, LOAD, TURN LEFT INTO KHOMO-EA-HLABA STREET, PROCEED AND TURN LEFT INTO R28 TO VEREENIGING, PROCEED AND PASS THE JHB-POTCH FOUR-WAY STOP. PROCEED ON R28 AND TURN LEFT INTO GOLDEN HIGHWAY, AND TURN RIGHT

INTO EVATON. COLLECT HAWKERS FROM THE FOLLOWING ADDRESS – 293 AVENDAL RD, 276 BATES ROAD, 293 WEST ROAD, 380 AVONDAL ROAD, 277 AVONDAL RD BACK THE SAME ROUTE

- 7.1.1.1 BEKKERSDAL MAIN TAXI RANK KHOMO-EA-HLABA (Origin), JOHANNESBURG WANDERES MAIN RANK (Destination) - GPWRDMGWTS0524(1000141001H600050394)FROM BEKKERSDAL TAXI RANK, LOAD, PROCEED INTO KHOMO-EA-HLABA STREET, PROCEED PASS BEKKERSDAL WEST CLINIC UNTIL STOP SIGN, TURN RIGHT INTO R28. AT THE FOUR-WAY STOP, TURN LEFT INTO N12, PROCEED PASS ZUURBEKOM GARAGE, DROP OFF AND PICK UP, PROCEED TO LENZ N12 ROBOT, DROP OFF ALONG THE ROAD, PROCEED PASS THE SOWETO TURN-OFF, PROCEED ON N12, TURN LEFT INTO M2 EAST AND THEN TURN INTO RISSIK STREET. TURN RIGHT INTO BREE STREET AND THEN TURN LEFT INTO WANDERERS STREET, PROCEED AND ENTER WANDERES TAXI RANK. DROP OFF AND LOAD AND BACK THE SAME ROUTE.
- 7.1.1.2 BEKKERSDAL MAIN TAXI RANK KHOMO-EA-HLABA (Origin), CARLETONVILLE MAIN TAXI RANK (Destination) -GPWRDMGWTS0529(10001410000M10050393)FROM BEKKERSDAL TAXI RANK ON KHOMO-EA-HLABA STREET, LOAD, TURN LEFT INTO R28, PROCEED PAST SIMUNYE SETTLEMENT UNTIL FOURWAY STOP (JOHANNESBURG-POTCHEFSTROOM). TURN RIGHT INTO N12 WEST, PROCEED AND TURN RIGHT INTO R501, PROCEED TO COROBRICK, DROP OFF, PROCEED TO EAST-DRIEFONTEIN ROAD, DROP OFF, PROCEED TO WEST-DRIEFONTEIN ROAD, DROP OFF, PROCEED TO FOURWAY STOP, TURN RIGHT INTO AGNEW ROAD, PROCEED OVER RAILWAY LINE INTO AGATE STREET, PROCEED PASS ANNAN ROAD, THEN TURN INTO ONXY AVENUE, AND THEN TURN LEFT INTO CARLETONVILLE TAXI RANK, DROP OFF AND LOAD AND BACK THE SAME ROUTE
- 7.1.1.2 BEKKERSDAL MAIN TAXI RANK KHOMO-EA-HLABA (Origin), WESTONARIA MAIN TAXI RANK (EDWARD STREET) (Destination) - GPWRDMGWTS0505(1000141001GU00050392)FROM BEKKERSDAL MAIN TAXI RANK, LOAD, TURN RIGHT INTO KHOMO-EA-HLABA STREET, PROCEED AND TURN LEFT INTO R28, PROCEED AND TURN RIGHT INTO VAN DER BEIJL STREET. DROP OFF AND PICK UP, PROCEED TO GRINAKER, DROP OFF AND PICK UP, THEN TURN LEFT TO RAILWAY CROSSING, THEN TURN RIGHT INTO INDUSTRIAL AREA INTO DARFCALL STREET, PROCEED AND TURN LEFT INTO EDWARD AVENUE, PROCEED AND TURN RIGHT INTO THE WESTONARIA EDWARD STREET TAXI RANK. DROP OFF AND LOAD.

RETURN THE SAM EROUTE

ALTERNATIVELY: FROM R28, DROP OFF AT REAKAGA ROAD, PROCEED AND TURN BACK INTO EDWARD STREET, PROCEED ON EDWARD AND DROP OFF ALONG THE ROAD, PROCEED UNTIL YOU EBTER THE WESTONARION EDWARD STREET TAXI RANK

RETURN: TURN RIGHT INTO FORBES STREET, TURN LEFT INTO BOTHA STREET, TURN RIGHT INTO EDWARD STREET, AND PROCEED THROUGH THE SAME ROUTE TO BEKKERSDAL MAIN TAXI RANK.

- 7.1.1.2 BEKKERSDAL MAIN TAXI RANK KHOMO-EA-HLABA (Origin), WESTERN AREAS MINE MAIN TAXI RANK (Destination) - GPWRDMGWTS0517(1000141001GV00050391)FROM BEKKERSDAL MAIN RANK KHOMO-EA-HLABA STREET, LOAD,TURN LEFT INTO R28 PROCEED, PROCEED PAST SIMUNYE SETTLEMENT, PROCEED TO FOUR WAY STOP, DROP OFF AND LOAD THEN TURN LEFT INTO N12, THEN TURN RIGHT INTO A PRIVATE ROAD LEADING STRAIGHT TO WESTERN AREAS MINE TAXI RANK, DROP OFF AND LOAD AND RETURN THE SAME ROUTE
- 7.1.1.2 BEKKERSDAL MAIN TAXI RANK KHOMO-EA-HLABA (Origin), LENASIA & BARA MAIN TAXI RANK (STATRADE ROUTE MALL) (Destination) - GPWRDMGWTS0521(1000141001H200050390)FROM BEKKERSDAL MAIN RANK, RIGHT INTO KHOMO-EA-HLABA STREET, LOAD, THEN TURN LEFT INTO R28, THEN TURN LEFT INTO N12 LEADING TO JOHANNESBURG, THEN TURN RIGHT INTO R558 LEADING TO LENASIA, THEN TURN LEFT AND PROCEED OVER THE RAILWAY CROSSING, PROCEED TO MAIN RANK TRADE ROUTE MALL, DROP OFF, THEN BACK TO N12 LEADING TO JOHANNESBURG, THEN TURN LEFT INTO OLD POTCHEFSTROOM ROAD, STRAIGHT, PASS PROTEA GARDENS MALL, DROP OFF, PROCEED TO MOROKA POLICE STATION, DROP OFF ALONG THE ROAD, PROCEED TO PIMVILLE, DROP OFF, PROCEED TO BARAGWANATH TAXI RANK, DROP OFF AND LOAD AND RETURN THE SAME ROUTE.
- 7.1.1.2 BEKKERSDAL MAIN TAXI RANK KHOMO-EA-HLABA (Origin), COOKE 1, 2,3 & DOORNKOP MINE TAXI RANK (Destination) - GPWRDMGWTS0530(1000141001HA10050389)FROM BEKKERSDAL MAIN RANK, LOAD, TURN LEFT INTO KHOMO-EA-HLABA STREET, TURN LEFT INTO PANYA-PANYA STREET, THEN PROCEED TOWARDS THE NORTH-WEST, EXIT INTO THE ROAD BETWEEN R28 & R559, THEN TURN RIGHT INTO COOKE 2 MINE RANK, DROP OFF AND LOAD, PROCEED TO COOKE 3 MINE RANK, DROP OFF AND LOAD,PROCEED TO COOKE 1 MINE RANK, DROP OFF AND LOAD,RETURN BACK TO R559, PROCEED AND TURN LEFT INTO R558, PROCEED AND RETURN THE SAME ROUTE TO BEKKERSDAL

- 7.1.1.2 BEKKERSDAL MAIN TAXI RANK KHOMO-EA-HLABA (Origin), LERATON HOSPITAL TAXI RANK (Destination) -GPWRDMGWTS0531(1000141001H910050388)FROM BEKKERSDAL MAIN RANK, LOAD, TURN LEFT INTO KHOMO-EA-HLABA STREET, TURN LEFT INTO PANYA-PANYA STREET, PROCEED TO THE NORTH WEST EXIT, TURN RIGHT INTO THE ROAD BETWEEN R28 & R558, THEN STRAIGHT AND TURN LEFT INTO R559. THEN STRAIGHT AND PASS A FOURWAY STOP, AND LEFT INTO LERATONG HOSPITAL MAIN TAXI RANK, DROP OFF AND LOAD. AND RETURN SAME ROUTE
- 7.1.1.2 BEKKERSDAL MAIN TAXI RANK KHOMO-EA-HLABA (Origin), VENTERSPOST AND TOWNSHIP PICK UP POINT NEXT TO POST OFFICE (Destination) - GPWRDMGWTS0532(1000141001H100050387)FROM BEKKERSDAL MAIN RANK, LOAD, TURN LEFT INTO KHOMO-EA-HLABA STREET, PROCEED STRAIGHT AND PASS THE R28, TURN RIGHT INTO A ROAD LEADING TO VENTERSPOST, PROCEED AND DROP OFF AT STOP SIGN, TURN RIGHT INTO VENTERSPOST PRIVATE ROAD, PROCEED AND ENTER VENTERSPOST TOWNSHIP TEMPORARY TAXI RANK NEXT TO POST OFFICE, DROP OFF AND LOAD. RETURN BACK THE SAME ROUTE
- 7.1.1.2 BEKKERSDAL MAIN TAXI RANK KHOMO-EA-HLABA (Origin), ELISBURG MINE TAXI RANK (Destination) -GPWRDMGWTS0537(1000141001GW00050386)FROM BEKKERSDAL MAIN RANK, LOAD, TURN LEFT INTO KHOMO-EA-HLABA STREET, PROCEED AND TURN LEFT INTO R28,TURN RIGHT INTO N12, PROCEED STRAIGHT UNTIL TURNING RIGHT INTO ROAD PASSING HILLSHAVEN, TURN LEFT INTO ROAD LEADING TO ELISBURG MINE TAXI RANK, DROP OFF AND LOAD AND RETURN BACK TO BEKKERSDAL PASS WESTONARIA
- 7.1.1.2 BEKKERSDAL MAIN TAXI RANK KHOMO-EA-HLABA (Origin), KLOOF MINE TAXI RANK (Destination) -GWRDMGWTS0536(1000141001GX00050384)FROM BEKKERSDAL MAIN RANK, LOAD, TURN LEFT INTO KHOMO-EA-HLABA STREET, PROCEED AND TURN LEFT INTO R28, TURN RIGHT INTO N12, THEN TURN LEFT INTO ROAD PASSING GLENHARVIE, THEN TURN LEFT INTO PRIVATE ROAD LEADING STRAIGHT TO KLOOF MINE TAXI RANK, DROP OFF AND LOAD AND RETURN BACK SAME ROUTE
- 7.1.1.2 BEKKERSDAL MAIN TAXI RANK KHOMO-EA-HLABA (Origin), CARLETONVILLE MAIN TAXI RANK (Destination) -GPWRDMGWTS0535(10001410000M10050385)FROM BEKKERSDAL MAIN RANK, LOAD, TURN LEFT INTO KHOMO-EA-HLABA STREET, PROCEED AND TURN LEFT INTO R28, PROCEED TILL FOUR-WAY STOP (JHB-POTCH), TURN RIGHT INTO N12 WEST, PROCEED AND TURN RIGHT INTO R501, PROCEED UNTIL FOUR-WAY STOP, TURN RIGHT INTO ADNEW STREET, PROCEED OVER RAILWAY LINE INTO AGATE STREET, PROCEED ACROSS ANNAN ROAD, PROCEED INTO ONXY AVENUE, THEN TURN LEFT INTO CARLETONVILLE TAXI RANK, DROP OFF AND LOAD AND BACK THE SAME ROUTE
- 7.1.1.3 BEKKERSDAL MAIN TAXI RANK KHOMO-EA-HLABA (Origin), LIBANON MINE TAXI RANK (Destination) -GPWRDMGWTS0534(1000141001GZ00050383)FROM BEKEKRSDAL MAIN RANK, LOAD, TURN LEFT INTO KHOMO-EA-HLABA STREET, PROCEED AND TURN LEFT INTO R28, TURN RIGHT INTO VANDERBIJL STREET, TURN LEFT AND PROCEED OVER RAILWAY LINE, TURN RIGHT INTO BRIDGES STREET, THEN PROCEED STRAIGHT TO LIBANON MINE TAXI RANK, DROP OFF AND LOAD RETURN USING SAME ROUTE BACK TO BEKKERSDAL
- 7.1.1.3 BEKKERSDAL MAIN TAXI RANK KHOMO-EA-HLABA (Origin), LEEUDOORN MINE TAXI RANK (Destination) -GPWRDMGWTS0533(1000141001GY00050382)FROM BEKKERSDAL MAIN RANK, LOAD, TURN LEFT INTO KHOMO-EA-HLABA STREET, PROCEED AND TURN LEFT INTO R28, THEN TURN RIGHT INTO N12, TURN LEFT INTO PRIVATE ROAD PASSING GLENHARVIE, THEN TURN RIGHT INTO LEEUDORN MINE TAXI RANK, DROP OFF AND LOAD. AND RETURN SAME ROUTE
- 7.1.1.3 WESTONARIA MAIN TAXI RANK (DAVIES STREET) (Origin), WESTERN AREAS MINE MAIN TAXI RANK (Destination) - GPWRDMGWTS0508(1000141001GV00050381)FROM WESTONARIA DAVIES STREET RANK, LOAD, PROCEED INTO PRESIDENT STREET, PROCEED INTO VAN RIEBECK STREET, PROCEED INTO NEPTUNUS STREET, THEN TURN RIGHT INTO R28, PROCEED AND TURN LEFT INTO N12, THEN TURN RIGHT INTO A PRIVATE ROAD LEADING STRAIGHT TO WESTERN AREAS MINE TAXI RANK, DROP OFF AND LOAD AND RETURN THE SAME ROUTE.
- 7.1.1.3 BEKKERSDAL MAIN TAXI RANK KHOMO-EA-HLABA (Origin), LIBANON MINE TAXI RANK (Destination) -GPWRDMGWTS0513(1001H51001GZ00050376)FROM BEKEKRSDAL MAIN RANK, LOAD, TURN LEFT INTO KHOMO-EA-HLABA STREET, PROCEED TO R28 ROAD,TURN LEFT INTO R28, TURN RIGHT INTO VANDERBIJL STREET, TURN LEFT AND PROCEED OVER THE RAIL-WAY CROSSING,THEN TURN RIGHT AND LEFT THEN PROCEED STRAIGHT AND TURN RIGHT INTO BRIDGES STREET, PROCEED STRAIGHT TO LIBANON MINE TAXI RANK, DROP OFF AND LOAD

RETURN USING SAME ROUTE BACK TO BEKKERSDAL

7.1.1.3 BEKKERSDAL MAIN TAXI RANK KHOMO-EA-HLABA (Origin), POORTJIE MAIN TAXI RANK (Destination) -GPWRDMGWTS0516(1000141001H000050380)FROM BEKKERSDAL MAIN RANK KHOMO-EA-HLABA STREET, LOAD, TURN LEFT INTO R28, PROCEED PAST SIMUNYE SETTLEMENT, PROCEED PASS FOUR WAY STOP, PROCEED ALONG R28 TO ENGEN GARAGE, DROP OFF AND PICK UP, THEN PROCEED STRAIGHT ALONG A ROAD LEADING TO VEREENIGING THEN TURN LEFT INTO A ROAD LEADING TO POORTJIE TAXI RANK, DROP OFF AND LOAD AND RETURN THE SAME ROUTE.

3) 3137 MODISAOTSILE STREET, BEKKERSDAL,

TRANSPORT SERVICES

Gazette Number: WR30 (18 Apr 2012)

5) 1 x 13 (Seating)

WESTONARIA, 1779 GREATER WESTONARIA

- 1) AOGPGP0110036 2) S.S SEHOSHE 4904185541082 4
- 4) not available New OL
- 6)
- 7.1.) Proposed List of Routes
- 7.1.1.) Minibus taxi-type service
- 7.1.1.1. BEKKERSDAL MAIN TAXI RANK KHOMO-EA-HLABA (Origin), POORTJIE MAIN TAXI RANK (Destination) -GPWRDMGWTS0516(1000141001H000050380)FROM BEKKERSDAL MAIN RANK KHOMO-EA-HLABA STREET, LOAD, TURN LEFT INTO R28, PROCEED PAST SIMUNYE SETTLEMENT, PROCEED PASS FOUR WAY STOP, PROCEED ALONG R28 TO ENGEN GARAGE, DROP OFF AND PICK UP, THEN PROCEED STRAIGHT ALONG A ROAD LEADING TO VEREENIGING THEN TURN LEFT INTO A ROAD LEADING TO POORTJIE TAXI RANK, DROP OFF AND LOAD AND RETURN THE SAME ROUTE.
- 7.1.1.2. WESTONARIA MAIN TAXI RANK (DAVIES STREET) (Origin), WESTERN AREAS MINE MAIN TAXI RANK (Destination) - GPWRDMGWTS0508(1000141001GV00050381)FROM WESTONARIA DAVIES STREET RANK, LOAD, PROCEED INTO PRESIDENT STREET, PROCEED INTO VAN RIEBECK STREET, PROCEED INTO NEPTUNUS STREET, THEN TURN RIGHT INTO R28, PROCEED AND TURN LEFT INTO N12, THEN TURN RIGHT INTO A PRIVATE ROAD LEADING STRAIGHT TO WESTERN AREAS MINE TAXI RANK, DROP OFF AND LOAD AND RETURN THE SAME ROUTE.
- 7.1.1.3. BEKKERSDAL MAIN TAXI RANK KHOMO-EA-HLABA (Origin), LEEUDOORN MINE TAXI RANK (Destination) -GPWRDMGWTS0533(1000141001GY00050382)FROM BEKKERSDAL MAIN RANK, LOAD, TURN LEFT INTO KHOMO-EA-HLABA STREET, PROCEED AND TURN LEFT INTO R28, THEN TURN RIGHT INTO N12, TURN LEFT INTO PRIVATE ROAD PASSING GLENHARVIE, THEN TURN RIGHT INTO LEEUDORN MINE TAXI RANK, DROP OFF AND LOAD. AND RETURN SAME ROUTE
- 7.1.1.4. BEKKERSDAL MAIN TAXI RANK KHOMO-EA-HLABA (Origin), LIBANON MINE TAXI RANK (Destination) -GPWRDMGWTS0534(1000141001GZ00050383)FROM BEKEKRSDAL MAIN RANK, LOAD, TURN LEFT INTO KHOMO-EA-HLABA STREET, PROCEED AND TURN LEFT INTO R28, TURN RIGHT INTO VANDERBIJL STREET, TURN LEFT AND PROCEED OVER RAILWAY LINE, TURN RIGHT INTO BRIDGES STREET, THEN PROCEED STRAIGHT TO LIBANON MINE TAXI RANK, DROP OFF AND LOAD RETURN USING SAME ROUTE BACK TO BEKKERSDAL
- 7.1.1.5. BEKKERSDAL MAIN TAXI RANK KHOMO-EA-HLABA (Origin), KLOOF MINE TAXI RANK (Destination) -GWRDMGWTS0536(1000141001GX00050384)FROM BEKKERSDAL MAIN RANK, LOAD, TURN LEFT INTO KHOMO-EA-HLABA STREET, PROCEED AND TURN LEFT INTO R28, TURN RIGHT INTO N12, THEN TURN LEFT INTO ROAD PASSING GLENHARVIE, THEN TURN LEFT INTO PRIVATE ROAD LEADING STRAIGHT TO KLOOF MINE TAXI RANK, DROP OFF AND LOAD AND RETURN BACK SAME ROUTE
- 7.1.1.6. BEKKERSDAL MAIN TAXI RANK KHOMO-EA-HLABA (Origin), CARLETONVILLE MAIN TAXI RANK (Destination) -GPWRDMGWTS0535(10001410000M10050385)FROM BEKKERSDAL MAIN RANK, LOAD, TURN LEFT INTO KHOMO-EA-HLABA STREET, PROCEED AND TURN LEFT INTO R28, PROCEED TILL FOUR-WAY STOP (JHB-POTCH), TURN RIGHT INTO N12 WEST, PROCEED AND TURN RIGHT INTO R501, PROCEED UNTIL FOUR-WAY STOP, TURN RIGHT INTO ADNEW STREET, PROCEED OVER RAILWAY LINE INTO AGATE STREET, PROCEED ACROSS ANNAN ROAD, PROCEED INTO ONXY AVENUE, THEN TURN LEFT INTO CARLETONVILLE TAXI RANK, DROP OFF AND LOAD AND BACK THE SAME ROUTE
- 7.1.1.7. BEKKERSDAL MAIN TAXI RANK KHOMO-EA-HLABA (Origin), ELISBURG MINE TAXI RANK (Destination) -GPWRDMGWTS0537(1000141001GW00050386)FROM BEKKERSDAL MAIN RANK, LOAD, TURN LEFT INTO KHOMO-EA-HLABA STREET, PROCEED AND TURN LEFT INTO R28,TURN RIGHT INTO N12, PROCEED STRAIGHT UNTIL TURNING RIGHT INTO ROAD PASSING HILLSHAVEN, TURN LEFT INTO ROAD LEADING TO ELISBURG MINE TAXI RANK, DROP OFF AND LOAD AND RETURN BACK TO BEKKERSDAL PASS WESTONARIA
- 7.1.1.8. BEKKERSDAL MAIN TAXI RANK KHOMO-EA-HLABA (Origin), VENTERSPOST AND TOWNSHIP PICK UP POINT NEXT TO POST OFFICE (Destination) - GPWRDMGWTS0532(1000141001H100050387)FROM BEKKERSDAL MAIN RANK, LOAD, TURN LEFT INTO KHOMO-EA-HLABA STREET, PROCEED STRAIGHT AND PASS THE R28, TURN RIGHT INTO A ROAD LEADING TO VENTERSPOST, PROCEED AND DROP OFF AT STOP SIGN, TURN RIGHT INTO VENTERSPOST PRIVATE ROAD, PROCEED AND ENTER VENTERSPOST TOWNSHIP TEMPORARY TAXI RANK NEXT TO POST OFFICE, DROP OFF AND LOAD. RETURN BACK THE SAME ROUTE

- 7.1.1.9. BEKKERSDAL MAIN TAXI RANK KHOMO-EA-HLABA (Origin), LERATON HOSPITAL TAXI RANK (Destination) -GPWRDMGWTS0531(1000141001H910050388)FROM BEKKERSDAL MAIN RANK, LOAD, TURN LEFT INTO KHOMO-EA-HLABA STREET, TURN LEFT INTO PANYA-PANYA STREET, PROCEED TO THE NORTH WEST EXIT, TURN RIGHT INTO THE ROAD BETWEEN R28 & R558, THEN STRAIGHT AND TURN LEFT INTO R559. THEN STRAIGHT AND PASS A FOURWAY STOP, AND LEFT INTO LERATONG HOSPITAL MAIN TAXI RANK, DROP OFF AND LOAD. AND RETURN SAME ROUTE
- 7.1.1.1 BEKKERSDAL MAIN TAXI RANK KHOMO-EA-HLABA (Origin), COOKE 1, 2,3 & DOORNKOP MINE TAXI RANK (Destination) - GPWRDMGWTS0530(1000141001HA10050389)FROM BEKKERSDAL MAIN RANK, LOAD, TURN LEFT INTO KHOMO-EA-HLABA STREET, TURN LEFT INTO PANYA-PANYA STREET, THEN PROCEED TOWARDS THE NORTH-WEST, EXIT INTO THE ROAD BETWEEN R28 & R559, THEN TURN RIGHT INTO COOKE 2 MINE RANK, DROP OFF AND LOAD, PROCEED TO COOKE 3 MINE RANK, DROP OFF AND LOAD,PROCEED TO COOKE 1 MINE RANK, DROP OFF AND LOAD, RETURN BACK TO R559, PROCEED AND TURN LEFT INTO R558, PROCEED AND RETURN THE SAME ROUTE TO BEKKERSDAL
- 7.1.1.1 BEKKERSDAL MAIN TAXI RANK KHOMO-EA-HLABA (Origin), LENASIA & BARA MAIN TAXI RANK (STATRADE ROUTE MALL) (Destination) GPWRDMGWTS0521(1000141001H200050390)FROM BEKKERSDAL MAIN RANK, RIGHT INTO KHOMO-EA-HLABA STREET, LOAD, THEN TURN LEFT INTO R28, THEN TURN LEFT INTO N12 LEADING TO JOHANNESBURG, THEN TURN RIGHT INTO R558 LEADING TO LENASIA, THEN TURN LEFT AND PROCEED OVER THE RAILWAY CROSSING, PROCEED TO MAIN RANK TRADE ROUTE MALL, DROP OFF, THEN BACK TO N12 LEADING TO JOHANNESBURG, THEN TURN LEFT INTO OLD POTCHEFSTROOM ROAD, STRAIGHT, PASS PROTEA GARDENS MALL, DROP OFF, PROCEED TO MOROKA POLICE STATION, DROP OFF ALONG THE ROAD, PROCEED TO PIMVILLE, DROP OFF, PROCEED TO BARAGWANATH TAXI RANK, DROP OFF AND LOAD AND RETURN THE SAME ROUTE.
- 7.1.1.1 BEKKERSDAL MAIN TAXI RANK KHOMO-EA-HLABA (Origin), WESTERN AREAS MINE MAIN TAXI RANK (Destination) - GPWRDMGWTS0517(1000141001GV00050391)FROM BEKKERSDAL MAIN RANK KHOMO-EA-HLABA STREET, LOAD, TURN LEFT INTO R28 PROCEED, PROCEED PAST SIMUNYE SETTLEMENT, PROCEED TO FOUR WAY STOP, DROP OFF AND LOAD THEN TURN LEFT INTO N12, THEN TURN RIGHT INTO A PRIVATE ROAD LEADING STRAIGHT TO WESTERN AREAS MINE TAXI RANK, DROP OFF AND LOAD AND RETURN THE SAME ROUTE
- 7.1.1.1 BEKKERSDAL MAIN TAXI RANK KHOMO-EA-HLABA (Origin), WESTONARIA MAIN TAXI RANK (EDWARD STREET) (Destination) - GPWRDMGWTS0505(1000141001GU00050392)FROM BEKKERSDAL MAIN TAXI RANK, LOAD, TURN RIGHT INTO KHOMO-EA-HLABA STREET, PROCEED AND TURN LEFT INTO R28, PROCEED AND TURN RIGHT INTO VAN DER BEIJL STREET. DROP OFF AND PICK UP, PROCEED TO GRINAKER, DROP OFF AND PICK UP, THEN TURN LEFT TO RAILWAY CROSSING, THEN TURN RIGHT INTO INDUSTRIAL AREA INTO DARFCALL STREET, PROCEED AND TURN LEFT INTO EDWARD AVENUE, PROCEED AND TURN RIGHT INTO THE WESTONARIA EDWARD STREET TAXI RANK. DROP OFF AND LOAD.

RETURN THE SAM EROUTE


ALTERNATIVELY: FROM R28, DROP OFF AT REAKAGA ROAD, PROCEED AND TURN BACK INTO EDWARD STREET, PROCEED ON EDWARD AND DROP OFF ALONG THE ROAD, PROCEED UNTIL YOU EBTER THE WESTONARION EDWARD STREET TAXI RANK

RETURN: TURN RIGHT INTO FORBES STREET, TURN LEFT INTO BOTHA STREET, TURN RIGHT INTO EDWARD STREET, AND PROCEED THROUGH THE SAME ROUTE TO BEKKERSDAL MAIN TAXI RANK.

- 7.1.1.1 BEKKERSDAL MAIN TAXI RANK KHOMO-EA-HLABA (Origin), CARLETONVILLE MAIN TAXI RANK (Destination) -GPWRDMGWTS0529(10001410000M10050393)FROM BEKKERSDAL TAXI RANK ON KHOMO-EA-HLABA STREET, LOAD, TURN LEFT INTO R28, PROCEED PAST SIMUNYE SETTLEMENT UNTIL FOURWAY STOP (JOHANNESBURG-POTCHEFSTROOM). TURN RIGHT INTO N12 WEST, PROCEED AND TURN RIGHT INTO R501, PROCEED TO COROBRICK, DROP OFF, PROCEED TO EAST-DRIEFONTEIN ROAD, DROP OFF, PROCEED TO WEST-DRIEFONTEIN ROAD, DROP OFF, PROCEED TO FOURWAY STOP, TURN RIGHT INTO AGNEW ROAD, PROCEED OVER RAILWAY LINE INTO AGATE STREET, PROCEED PASS ANNAN ROAD, THEN TURN INTO ONXY AVENUE, AND THEN TURN LEFT INTO CARLETONVILLE TAXI RANK, DROP OFF AND LOAD AND BACK THE SAME ROUTE
- 7.1.1.1 BEKKERSDAL MAIN TAXI RANK KHOMO-EA-HLABA (Origin), JOHANNESBURG WANDERES MAIN RANK (Destination) - GPWRDMGWTS0524(1000141001H600050394)FROM BEKKERSDAL TAXI RANK, LOAD, PROCEED INTO KHOMO-EA-HLABA STREET, PROCEED PASS BEKKERSDAL WEST CLINIC UNTIL STOP SIGN, TURN RIGHT

2

CONTINUES ON PAGE 322-PART 3



INTO R28. AT THE FOUR-WAY STOP, TURN LEFT INTO N12, PROCEED PASS ZUURBEKOM GARAGE, DROP OFF AND PICK UP, PROCEED TO LENZ N12 ROBOT, DROP OFF ALONG THE ROAD, PROCEED PASS THE SOWETO TURN-OFF, PROCEED ON N12, TURN LEFT INTO M2 EAST AND THEN TURN INTO RISSIK STREET. TURN RIGHT INTO BREE STREET AND THEN TURN LEFT INTO WANDERERS STREET, PROCEED AND ENTER WANDERES TAXI RANK. DROP OFF AND LOAD AND BACK THE SAME ROUTE.

- 7.1.1.1 BEKKERSDAL MAIN TAXI RANK KHOMO-EA-HLABA (Origin), MACHAENENG TAXI RANK (Destination) -GPWRDMGWTS0547(1000141001H800050395)FROM BEKKERSDAL TAXI RANK, LOAD, TURN LEFT INTO KHOMO-EA-HLABA STREET, PROCEED AND TURN LEFT INTO R28 TO VEREENIGING, PROCEED AND PASS THE JHB-POTCH FOUR-WAY STOP. PROCEED ON R28 AND TURN LEFT INTO GOLDEN HIGHWAY, AND TURN RIGHT INTO EVATON. COLLECT HAWKERS FROM THE FOLLOWING ADDRESS – 293 AVENDAL RD, 276 BATES ROAD, 293 WEST ROAD, 380 AVONDAL ROAD, 277 AVONDAL RD BACK THE SAME ROUTE
- 7.1.1.1 WESTONARIA MAIN TAXI RANK (FORGES STREET) (Origin), RANDFONTEIN STATION MAIN TAXI RANK (Destination) - GPWRDMGWTS0501(1001GT1001G110050397)FROM WESTONARIA FORBES STREET MAIN TAXI RANK, LOAD, PROCEED INTO FORBES STREET, PROCEED INTO BOTHA STREET, PROCEED TO EDWARD STREET, PROCEED INTO R28, DROP-OFF AND LOAD NEXT TO SEGAETSHO ROAD, PROCEED TO NGQONYELA STREET, DROP -OFF AND PICK UP, PROCEED TO FOUR WAYS STOP, DROP OFF, PROCEED TO RANDFONTEIN MAIN REEF ROAD AND THEN TURN LEFT INTO TWEEDE STREET, TURN RIGHT INTO VILLAGE STREET, DROP OFF, PROCEED TO SUTHERLAND STREET, TURN RIGHT INTO RANDFONTEIN STATION MAIN TAXI RANK, DROP OFF AND LOAD. RETURN THE SAME ROUTE
- 7.1.1.1 BEKKERSDAL MAIN TAXI RANK KHOMO-EA-HLABA (Origin), RANDFONTEIN STATION MAIN TAXI RANK (Destination) - GPWRDMGWTS0525(1000141001G110050398)FROM KHOMO-EA-HLABA STREET, LOAD, TURN RIGHT INTO R28 TO RANDFONTEIN, PROCEED TO PELZVALLEY ROAD, DROP OFF AND PICK UP ALONG THE ROAD, PROCEED TO SEGAETSHO ROAD, DROP OFF AND PICK UP, PROCEED TO NGQONYELA STREET, DROP OFF AND PICK UP, PROCEED TO FOUR WAY STOP, DROP OFF, PROCEED TO RANDFONTEIN MAIN REEF ROAD, TURN LEFT INTO TWEEDE STREET, AND TURN RIGHT INTO VILLAGE STREET, DROP OFF, PROCEED TO SUTHERLAND STREET, TURN LEFT AND ENTER RANDFONTEIN STATION MAIN TAXI RANK, DROP OFF AND LOAD AND RETURN SAME ROUTE.
- 7.1.1.1 WESTONARIA MAIN TAXI RANK (DAVIES STREET) (Origin), LEEUDOORN MINE TAXI RANK (Destination) -GPWRDMGWTS0512(1000VO1001GY00050399)FROM WESTONARIA DAVIES STREET MAIN RANK, LOAD, TURN LEFT INTO PRESIDENT STEIN STREET, PROCEED AND TURN RIGHT INTO VAN BIEBEEK STREET, TURN RIGHT INTO JAN BLIGNAUT ROAD, PROCEED AND JOIN N12 LEADING TO POTCEFSTROOM, THEN TURN LEFT INTO A PRIVATE ROAD, DROP OFF AND LOAD, PROCEED PASS GLENHARVIE, THEN TURN RIGHT INTO A PRIVATE ROAD LEADING TO LEEUDORN MINE TAXI RANK, DROP OFF AND LOAD AND RETURN THE SAME ROUTE
- 7.1.1.2 WESTONARIA MAIN TAXI RANK (DAVIES STREET) (Origin), POORTJIE MAIN TAXI RANK (Destination) -GPWRDMGWTS0515(1000VO1001H000050400)FROM WESTONARIA DAVIES STREET RANK, LOAD, PROCEED INTO PRESIDENT STREET, PROCEED INTO NEPTUNUS STREET, THEN TURN RIGHT INTO R28, PROCEED PASS FOUR WAY STOP, ALONG R28 DROP OFF, PROCEED TO ENGEN GARAGE DROP OFF AND PICK UP, PROCEED TO JACHFONTEIN, DROP OFF AND PICK UP, PROCEED AND TURN LEFT INTO A ROAD LEADING TO POORTJIE MAIN RANK, DROP OFF AND LOAD AND RETURN THE SAME ROUTE
- 7.1.1.2 BEKKERSDAL MAIN TAXI RANK KHOMO-EA-HLABA (Origin), WESTERN AREAS MINE MAIN TAXI RANK (Destination) - GPWRDMGWTS0538(1000VO1001GV00050401)FROM BEKKERSDAL MAIN TAXI RANK, LOAD, TURN LEFT INTO KHOMO-EA-HLABA STREET, TURN LEFT INTO R28, PROCEED PAST SIMUNYE SETTLEMENT, TURN LEFT INTO N12, THEN TURN RIGHT INTO PRIVATE ROAD LEADING TO WESTERN AREAS MINE TAXI RANK, DROP OFF AND LOAD. AND RETURN THE SAME ROUTE
- 7.1.1.2 WESTONARIA MAIN TAXI RANK (DAVIES STREET) (Origin), ELISBURG MINE TAXI RANK (Destination) -GPWRDMGWTS0509(1000VO1001GW00050402)FROM WESTONARIA DAVIES STREET RANK, LOAD, PROCEED INTO PRESIDENT STREET, PROCEED INTO VAN RIEBEECK STREET, PROCEED INTO NEPTUNUS STREET, THEN TURN RIGHT INTO R28, PROCEED PASS FOUR WAY STOP, DROP OFF AND PICK UP ALONG R28, PROCEED INTO R28 ROAD LEADING TO VEREENIGING, THEN TURN RIGHT INTO A PRIVATE ROAD PASSING HILLSHAVEN, DROP OFF AND PICK UP, THEN PROCEED INTO D1520 ROAD, TURN LEFT INTO A PRIVATE ROAD LEADING TO ELISBURG MINE TAXI RANK. DROP OFF AND LOAD AND RETURN THE SAME ROUTE.
- 7.1.1.2 WESTONARIA MAIN TAXI RANK (DAVIES STREET) (Origin), LENASIA & BARA STATION MAIN TAXI RANK (TRADE ROUTE MALL) (Destination) GPWRDMGWTS0522(1000VO1001H300050403)FROM WESTONARIA DAVIES

STREET RANK, LOAD, PROCEED INTO PRESIDENT STREET, PROCEED INTO VAN RIEBEECK STREET, PROCEED INTO NEPUTUNUS STREET, TURN RIGHT INTO R28, THEN LEFT INTO N12, PROCEED TO ZUURBEKOM GARAGE, DROP OFF AND LOAD, PROCEED INTO R558, LEADING TO LENASIA, PROCEED OVER THE RAILWAY CROSSING, PROCEED TO TRADE ROUTE MALL MAIN RANK, DROP OFF BACK, RETURN BACK TO N12 LEADING TO JOHANNESBURG, THEN TURN LEFT INTO OLD POTCHEFSTROOM ROAD, PROCEED TO PROTEA GARDEN MALL, DROP OFF, PROCEED TO MOROKA POLICE STATION, DROP OFF ALONG THE ROAD, PROCEED TO BARAGWANATH TAXI RANK, DROP OFF AND LOAD.

AND RETURN THE SAME ROUTE

- 7.1.1.2 WESTONARIA MAIN TAXI RANK (DAVIES STREET) (Origin), KLOOF MINE TAXI RANK (Destination) -GPWRDMGWTS0510(1000VO1001GX00050404)FROM WESTONARIA DAVIES STREET TAXI RANK, LOAD, TURN LEFT INTO PRESIDENT STYN STREET, TURN RIGHT INTO VAN RIEBEECK STREET, TURN RIGHT INTO JAN BLIGNAUT STREET, THEN TURN RIGHT INTO N12 LEADING TO POTCHEFSTROOM, THEN TURN LEFT INTO A PRIVATE ROAD, DROP OFF AND PICK UP, TURN LEFT INTO BURNSKLOOF DRIVE, DROP OFF NEXT TO TOTAL GARAGE, PROCEED AND TURN LEFT INTO WATERKLOOF STREET, PROCEED PASS FOURWAY STOP, TURN RIGHT INTO BLOMSKLOOF DRIVE, PROCEED AND DROP OFF, AND PICK UP AT SPAR, PROCEED AND TURN RIGHT INTO DE VILLIERSKLOOF STREET, DROP OFF, PROCEED AND TURN LEFT INTO PROTEA AVENUE, DROP OFF, TURN BACK AT PINE STREET AND RETURN ALONG PROTEA AVENUE, TURN LEFT INTO GLENHARVIE ROAD, PROCEED PASS KLOOF MINE MAIN OFFICES, PROCEED AND TURN LEFT NEXT TO THE KLOOF OLD POST OFFICES, PROCEED AND TURN RIGHT INTO THE MINE MAIN GATE, PROCEED INTO THE MINE TAXI RANK, DROP OFF AND LOAD.RETURN THE SAME ROUTE
- 7.1.1.2 WESTONARIA MAIN TAXI RANK (EDWARD STREET) (Origin), COOKE 3 MINE TAXI RANK (Destination) -GPWRDMGWTS0527(1001GU1001HB10050405)FROM WESTONARIA EDWARD STREET MAIN TAXI RANK, LOAD, TURN RIGHT FORBES STREET, PROCEED AND TURN LEFT INTO VAN REEBIEK STREET, TURN LEFT INTO NEPTUNUS STREET, TURN RIGHT INTO R28, TURN LEFT INTO N12, PROCEED PASS SIMUNYE EXT 4, TURN LEFT INTO COOK SECTION PRIVATE RD, PROCEED ACROSS RAILWAY LINE, PROCEED AND ENTER COOK 3 MINE TAXI RANK, DROP OFF AND LOAD. RETURN THE SAME ROUTE
- 7.1.1.2 WESTONARIA MAIN TAXI RANK (DAVIES STREET) (Origin), VENTERSPOST AND TOWNSHIP PICK UP POINT NEXT TO POST OFFICE (Destination) - GPWRDMGWTS0520(1001GU1001H100050406)FROM WESTONARIA FORBES RANK, LOAD, TURN LEFT INTO FORBES STREET, THEN LEFT INTO CONDRINGTON STREET, THEN RIGHT OVER THE RAILWAY CROSSING, PROCEED AND TURN LEFT INTO VANDERBIJL STREET, PROCEED STRAIGHT TO VENTERPOST MINE, DROP OFF AND LOAD, THEN PROCEED TO VENTERPOST TOWNSHIP, DROP OFF AND LOAD. AND RETURN THE SAME ROUTE.
- 7.1.1.2 WESTONARIA MAIN TAXI RANK (DAVIES STREET) (Origin), RANDFONTEIN STATION MAIN TAXI RANK (Destination) - GPWRDMGWTS0526(1001GT1001G110050407)FROM FORBES STREET TAXI RANK, LOAD, PROCEED INTO FORBES STREET, PROCEED INTO BOTHA STREET, PROCEED UP TO EDWARDS STREET, TURN RIGHT INTO R28, PROCEED TO PEZVALLEY ROAD, DROP OFF, PROCEED TO SEGAETSHO ROAD DROP OFF, PROCEED TO NGQONYELA STREET, DROP OFF, PROCEED TO FOUR-WAY STOP, DROP OFF, PROCEED TO MAIN REEF ROAD IN RANDFONTEIN, TURN LEFT INTO TWEEDE STREET, TURN RIGHT INTO VILLAGE STREET, DROP OFF, PROCEED TO SUTHERLAND STREET, TURN LEFT INTO RANDFONTEIN STATION TAXI RANK, DROP OFF AND LOAD AND RETURN THE SAME ROUTE.
- 7.1.1.2 BEKKERSDAL MAIN TAXI RANK KHOMO-EA-HLABA (Origin), LEEUDOORN MINE TAXI RANK (Destination) -GPWRDMGWTS0511(1001H51001GY00051613)FROM BEKKERSDAL MAIN TAXI RANK, LOAD, TURN RIGHT INTO KHOMO-EA-HLABA STREET, PROCEED TO R28 ROAD, TURN LEFT INTO R28, THEN TURN RIGHT INTO N12, LEADING TO POTCHEFSTROOM, THEN TURN LEFT INTO A PRIVATE ROAD, DROP OFF AND LOAD, PROCEED PASS GLENHARVIE, THEN TURN RIGHT INTO A PRIVATE ROAD LEADING TO LEEUDORN MINE TAXI RANK DROP OFF AND LOAD AND RETURN THE SAME ROUTE.
- 7.1.1.2 WESTONARIA MAIN TAXI RANK (DAVIES STREET) (Origin), LIBANON MINE TAXI RANK (Destination) -GPWRDMGWTS0514(1000VO1001GZ00051614)FROM WESTONARIA DAVIES STREET TAXI RANK, LOAD, TURN LEFT INTO PRESIDENT STYN STREET, TURN RIGHT INTO BOTHA STREET WHICH JOINS BRIDGES STREET, THEN PROCEED STRAIGHT TO LIBANON MINE TAXI RANK. DROP OFF AND LOAD. AND RETURN THE SAME ROUTE
- 7.1.1.3 WESTONARIA MAIN TAXI RANK (DAVIES STREET) (Origin), CARLETONVILLE MAIN TAXI RANK (Destination) -GPWRDMGWTS0528(1000VO10000M10051617)FROM DAVIES STREET TAXI RANK, LOAD, PROCEED INTO ALLEN STREET, TURN RIGHT INTO BOTHA STREET, TURN LEFT INTO LIBANON GOLD MINE PRIVATE ROAD, THEN TURN RIGHT INTO N12 (JOHANNESBURG-POTCHEFSTROOM ROAD), THEN TURN RIGHT INTO R501, PROCEED PASS COROBRICK, DROP OFF, PROCEED TO EAST-DRIEFONTEIN ROAD, DROP OFF, PROCEED TO

WEST-DRIEFONTEIN ROAD, DROP OFF, PROCEED TO FOUR WAY STOP, TURN INTO AGNEW STREET, PROCEED OVER RAILWAY LINE INTO AGATE STREET, PROCEED PASS ANNAN ROAD, THEN TURN INTO ONYX AVENUE, THEN TURN LEFT INTO CARLETONVILLE TAXI RANK, DROP OFF AND LOAD. AND BACK SAME ROUTE.

- 7.1.1.3 BEKKERSDAL MAIN TAXI RANK KHOMO-EA-HLABA (Origin), LIBANON MINE TAXI RANK (Destination) -GPWRDMGWTS0513(1001H51001GZ00050376)FROM BEKEKRSDAL MAIN RANK, LOAD, TURN LEFT INTO KHOMO-EA-HLABA STREET, PROCEED TO R28 ROAD,TURN LEFT INTO R28, TURN RIGHT INTO VANDERBIJL STREET, TURN LEFT AND PROCEED OVER THE RAIL-WAY CROSSING,THEN TURN RIGHT AND LEFT THEN PROCEED STRAIGHT AND TURN RIGHT INTO BRIDGES STREET, PROCEED STRAIGHT TO LIBANON MINE TAXI RANK, DROP OFF AND LOAD RETURN USING SAME ROUTE BACK TO BEKKERSDAL
- 7.1.1.3 BEKKERSDAL MAIN TAXI RANK KHOMO-EA-HLABA (Origin), POORTJIE MAIN TAXI RANK (Destination) -GWRDMGWTS0539(1001H51001H000050377)FROM BEKKERSDAL KHOMO-EA-HLABA TAXI RANK, LOAD, TURN LEFT INTO KHOMO-EA-HLABA STREET, PROCEED AND TURN LEFT INTO R28, PROCEED PASS FOURWAY STOP (JHB-POTCH), PROCEED ON R28 AND ENTER POORTJIE MAIN TAXI RANK, DROP OFF AND LOAD AND BACK USING SAME ROUTE TO BEKKERSDAL VIA WESTONARIA
- 7.1.1.3 BEKKERSDAL MAIN TAXI RANK KHOMO-EA-HLABA (Origin), KLOOF MINE TAXI RANK (Destination) -GPWRDMGWTS0519(1001H51001GX00050378)FROM BEKKERSDAL MAIN RANK INTO KHOMO-EA-HLABA STREET, LOAD, TURN LEFT INTO R28, PROCEED PAST SIMUNYE SETTLEMENT INTO FOURWAY STOP, THEN TURN RIGHT INTO N12, PROCEED TILL PROTEA, DROP OFF AND LOAD ALONG THE ROAD, PROCEED TILL LIBANON PRIVATE ROAD, DROP OFF AND PICK UP ALONG THE ROAD, PROCEED AND TURN LEFT INTO GLENHARVIE PRIVATE ROAD, PROCEED AND TURN LEFT INTO BARNSKLOOF DRIVE, DROP OFF AND PICK UP NEXT TO TOTAL GARAGE, PROCEED AND DROP OFF ALONG THE ROAD TILL STOP SIGN, THEN TURN LEFT INTO WATERSKLOOF STREET, PROCEED PASSING FOUR-WAY STOP, TURN RIGHT INTO BLOMSKLOOF STREET, DROP OFF AND PICK UP AT SPAR, PROCEED AND TURN RIGHT INTO DEVILLIERS KLOOF STREET, DROP OFF AND PICK UP AT SPAR, PROCEED AND TURN RIGHT INTO DEVILLIERS KLOOF STREET, DROP OFF AND PICK UP TILL T-JUNCTION, TURN LEFT INTO PROTEA STREET, PROCEED AND DROP OFF/PICK UP TILL PINE STREET AND RETURN THE SAME ROUTE, TURN LEFT INTO GLENHARVIE/KLOOF PRIVATE ROAD, PROCEED PASS KLOOF MINE OFFICES, DROP OFF AND PICK UP ALONG THE ROAD, PROCEED TO THREE WAY STOP AND TURN LEFT INTO KLOOF MINE TAXI RANK, DROP OFF AND LOAD AND BACK THE SAME ROUTE.
- 7.1.1.3 BEKKERSDAL MAIN TAXI RANK KHOMO-EA-HLABA (Origin), ELISBURG MINE TAXI RANK (Destination) -GPWRDMGWTS0518(1000141001GW00050379)FROM BEKKERSDAL MAIN RANK INTO KHOMO-EA-HLABA STREET, LOAD; PROCEED TO R28 ROAD, TURN LEFT INTO R28, THEN PROCEED STRAIGHT AND CROSS THE FOUR WAY STOP, DROP OFF AND PICK UP, THEN TURN RIGHT INTO A ROAD WHICH PASSES HILLSHAVEN, THEN TURN LEFT INTO A ROAD LEADING TOWARD THE MINE AND TURN LEFT INTO A PRIVATE MINE ROAD LEADING TO ELISBURG MINE RANK AND RETURN THE SAME ROUTE

1) AOGPGP0110154 2) MZ SONDLANA 5909035833083 7	3) 2553 DOORNKOP EXT1, SUNRISE, ROODEPOORT, 1724 GREATER WESTONARIA TRANSPORT SERVICES
4) not available New OL	5) 1 x 14 (Seating)
6)	Gazette Number: WR30 (18 Apr 2012)

- 7.1.) Proposed List of Routes
- 7.1.1.) Minibus taxi-type service
- 7.1.1.1. BEKKERSDAL MAIN TAXI RANK KHOMO-EA-HLABA (Origin), KLOOF MINE TAXI RANK (Destination) -GPWRDMGWTS0519(1001H51001GX00050378)FROM BEKKERSDAL MAIN RANK INTO KHOMO-EA-HLABA STREET, LOAD, TURN LEFT INTO R28, PROCEED PAST SIMUNYE SETTLEMENT INTO FOURWAY STOP, THEN TURN RIGHT INTO N12, PROCEED TILL PROTEA, DROP OFF AND LOAD ALONG THE ROAD, PROCEED TILL LIBANON PRIVATE ROAD, DROP OFF AND PICK UP ALONG THE ROAD, PROCEED AND TURN LEFT INTO GLENHARVIE PRIVATE ROAD, PROCEED AND TURN LEFT INTO BARNSKLOOF DRIVE, DROP OFF AND PICK UP NEXT TO TOTAL GARAGE, PROCEED AND DROP OFF ALONG THE ROAD TILL STOP SIGN, THEN TURN LEFT INTO WATERSKLOOF STREET, PROCEED PASSING FOUR-WAY STOP, TURN RIGHT INTO BLOMSKLOOF STREET, DROP OFF AND PICK UP AT SPAR, PROCEED AND TURN RIGHT INTO DEVILLIERS KLOOF STREET, DROP OFF AND PICK UP TILL T-JUNCTION, TURN LEFT INTO PROTEA STREET, PROCEED AND DROP OFF/PICK UP TILL PINE STREET AND RETURN THE SAME ROUTE, TURN LEFT INTO GLENHARVIE/KLOOF PRIVATE ROAD, PROCEED PASS KLOOF MINE OFFICES, DROP OFF AND PICK UP ALONG THE ROAD, PROCEED TO THREE

WAY STOP AND TURN LEFT INTO KLOOF MINE TAXI RANK, DROP OFF AND LOAD AND BACK THE SAME ROUTE.

- 7.1.1.2. BEKKERSDAL MAIN TAXI RANK KHOMO-EA-HLABA (Origin), POORTJIE MAIN TAXI RANK (Destination) -GWRDMGWTS0539(1001H51001H000050377)FROM BEKKERSDAL KHOMO-EA-HLABA TAXI RANK, LOAD, TURN LEFT INTO KHOMO-EA-HLABA STREET, PROCEED AND TURN LEFT INTO R28, PROCEED PASS FOURWAY STOP (JHB-POTCH), PROCEED ON R28 AND ENTER POORTJIE MAIN TAXI RANK, DROP OFF AND LOAD AND BACK USING SAME ROUTE TO BEKKERSDAL VIA WESTONARIA
- 7.1.1.3. WESTONARIA MAIN TAXI RANK (DAVIES STREET) (Origin), CARLETONVILLE MAIN TAXI RANK (Destination) -GPWRDMGWTS0528(1000VO10000M10051617)FROM DAVIES STREET TAXI RANK, LOAD, PROCEED INTO ALLEN STREET, TURN RIGHT INTO BOTHA STREET, TURN LEFT INTO LIBANON GOLD MINE PRIVATE ROAD, THEN TURN RIGHT INTO N12 (JOHANNESBURG-POTCHEFSTROOM ROAD), THEN TURN RIGHT INTO R501, PROCEED PASS COROBRICK, DROP OFF, PROCEED TO EAST-DRIEFONTEIN ROAD, DROP OFF, PROCEED TO WEST-DRIEFONTEIN ROAD, DROP OFF, PROCEED TO FOUR WAY STOP, TURN INTO AGNEW STREET, PROCEED OVER RAILWAY LINE INTO AGATE STREET, PROCEED PASS ANNAN ROAD, THEN TURN INTO ONYX AVENUE, THEN TURN LEFT INTO CARLETONVILLE TAXI RANK, DROP OFF AND LOAD. AND BACK SAME ROUTE.
- 7.1.1.4. BEKKERSDAL MAIN TAXI RANK KHOMO-EA-HLABA (Origin), LEEUDOORN MINE TAXI RANK (Destination) -GPWRDMGWTS0511(1001H51001GY00051613)FROM BEKKERSDAL MAIN TAXI RANK, LOAD, TURN RIGHT INTO KHOMO-EA-HLABA STREET, PROCEED TO R28 ROAD, TURN LEFT INTO R28, THEN TURN RIGHT INTO N12, LEADING TO POTCHEFSTROOM, THEN TURN LEFT INTO A PRIVATE ROAD, DROP OFF AND LOAD, PROCEED PASS GLENHARVIE, THEN TURN RIGHT INTO A PRIVATE ROAD LEADING TO LEEUDORN MINE TAXI RANK DROP OFF AND LOAD AND RETURN THE SAME ROUTE.
- 7.1.1.5. WESTONARIA MAIN TAXI RANK (DAVIES STREET) (Origin), RANDFONTEIN STATION MAIN TAXI RANK (Destination) - GPWRDMGWTS0526(1001GT1001G110050407)FROM FORBES STREET TAXI RANK, LOAD, PROCEED INTO FORBES STREET, PROCEED INTO BOTHA STREET, PROCEED UP TO EDWARDS STREET, TURN RIGHT INTO R28, PROCEED TO PEZVALLEY ROAD, DROP OFF, PROCEED TO SEGAETSHO ROAD DROP OFF, PROCEED TO NGQONYELA STREET, DROP OFF, PROCEED TO FOUR-WAY STOP, DROP OFF, PROCEED TO MAIN REEF ROAD IN RANDFONTEIN, TURN LEFT INTO TWEEDE STREET, TURN RIGHT INTO VILLAGE STREET, DROP OFF, PROCEED TO SUTHERLAND STREET, TURN LEFT INTO RANDFONTEIN STATION TAXI RANK, DROP OFF AND LOAD AND RETURN THE SAME ROUTE.
- 7.1.1.6. WESTONARIA MAIN TAXI RANK (DAVIES STREET) (Origin), LIBANON MINE TAXI RANK (Destination) -GPWRDMGWTS0514(1000VO1001GZ00051614)FROM WESTONARIA DAVIES STREET TAXI RANK, LOAD, TURN LEFT INTO PRESIDENT STYN STREET, TURN RIGHT INTO BOTHA STREET WHICH JOINS BRIDGES STREET, THEN PROCEED STRAIGHT TO LIBANON MINE TAXI RANK. DROP OFF AND LOAD. AND RETURN THE SAME ROUTE
- 7.1.1.7. WESTONARIA MAIN TAXI RANK (DAVIES STREET) (Origin), VENTERSPOST AND TOWNSHIP PICK UP POINT NEXT TO POST OFFICE (Destination) - GPWRDMGWTS0520(1001GU1001H100050406)FROM WESTONARIA FORBES RANK, LOAD, TURN LEFT INTO FORBES STREET, THEN LEFT INTO CONDRINGTON STREET, THEN RIGHT OVER THE RAILWAY CROSSING, PROCEED AND TURN LEFT INTO VANDERBIJL STREET, PROCEED STRAIGHT TO VENTERPOST MINE, DROP OFF AND LOAD, THEN PROCEED TO VENTERPOST TOWNSHIP, DROP OFF AND LOAD. AND RETURN THE SAME ROUTE.
- 7.1.1.8. WESTONARIA MAIN TAXI RANK (DAVIES STREET) (Origin), LENASIA & BARA STATION MAIN TAXI RANK (TRADE ROUTE MALL) (Destination) - GPWRDMGWTS0522(1000VO1001H300050403)FROM WESTONARIA DAVIES STREET RANK, LOAD, PROCEED INTO PRESIDENT STREET, PROCEED INTO VAN RIEBEECK STREET, PROCEED INTO NEPUTUNUS STREET, TURN RIGHT INTO R28, THEN LEFT INTO N12, PROCEED TO ZUURBEKOM GARAGE, DROP OFF AND LOAD, PROCEED INTO R558, LEADING TO LENASIA, PROCEED OVER THE RAILWAY CROSSING, PROCEED TO TRADE ROUTE MALL MAIN RANK, DROP OFF BACK, RETURN BACK TO N12 LEADING TO JOHANNESBURG, THEN TURN LEFT INTO OLD POTCHEFSTROOM ROAD, PROCEED TO PROTEA GARDEN MALL, DROP OFF, PROCEED TO MOROKA POLICE STATION, DROP OFF ALONG THE ROAD, PROCEED TO PIMVILLE, DROP OFF ALONG THE ROAD , PROCEED TO BARAGWANATH TAXI RANK, DROP OFF AND LOAD.
 - AND RETURN THE SAME ROUTE
- 7.1.1.9. WESTONARIA MAIN TAXI RANK (EDWARD STREET) (Origin), COOKE 3 MINE TAXI RANK (Destination) -GPWRDMGWTS0527(1001GU1001HB10050405)FROM WESTONARIA EDWARD STREET MAIN TAXI RANK, LOAD, TURN RIGHT FORBES STREET, PROCEED AND TURN LEFT INTO VAN REEBIEK STREET, TURN LEFT INTO NEPTUNUS STREET, TURN RIGHT INTO R28, TURN LEFT INTO N12, PROCEED PASS SIMUNYE EXT 4, TURN

LEFT INTO COOK SECTION PRIVATE RD, PROCEED ACROSS RAILWAY LINE, PROCEED AND ENTER COOK 3 MINE TAXI RANK, DROP OFF AND LOAD. RETURN THE SAME ROUTE

- 7.1.1.1 WESTONARIA MAIN TAXI RANK (DAVIES STREET) (Origin), KLOOF MINE TAXI RANK (Destination) -GPWRDMGWTS0510(1000VO1001GX00050404)FROM WESTONARIA DAVIES STREET TAXI RANK, LOAD, TURN LEFT INTO PRESIDENT STYN STREET, TURN RIGHT INTO VAN RIEBEECK STREET, TURN RIGHT INTO JAN BLIGNAUT STREET, THEN TURN RIGHT INTO N12 LEADING TO POTCHEFSTROOM, THEN TURN LEFT INTO A PRIVATE ROAD, DROP OFF AND PICK UP, TURN LEFT INTO BURNSKLOOF DRIVE, DROP OFF NEXT TO TOTAL GARAGE, PROCEED AND TURN LEFT INTO WATERKLOOF STREET, PROCEED PASS FOURWAY STOP, TURN RIGHT INTO BLOMSKLOOF DRIVE, PROCEED AND DROP OFF, AND PICK UP AT SPAR, PROCEED AND TURN RIGHT INTO BLOMSKLOOF STREET, DROP OFF, PROCEED AND TURN LEFT INTO PROTEA AVENUE, DROP OFF, TURN BACK AT PINE STREET AND RETURN ALONG PROTEA AVENUE, TURN LEFT INTO GLENHARVIE ROAD, PROCEED PASS KLOOF MINE MAIN OFFICES, PROCEED AND TURN LEFT NO THE KLOOF OLD POST OFFICES, PROCEED AND TURN RIGHT INTO THE MINE MAIN GATE, PROCEED INTO THE MINE TAXI RANK, DROP OFF AND LOAD.RETURN THE SAME ROUTE
- 7.1.1.1 WESTONARIA MAIN TAXI RANK (DAVIES STREET) (Origin), ELISBURG MINE TAXI RANK (Destination) -GPWRDMGWTS0509(1000VO1001GW00050402)FROM WESTONARIA DAVIES STREET RANK, LOAD, PROCEED INTO PRESIDENT STREET, PROCEED INTO VAN RIEBEECK STREET, PROCEED INTO NEPTUNUS STREET, THEN TURN RIGHT INTO R28, PROCEED PASS FOUR WAY STOP, DROP OFF AND PICK UP ALONG R28, PROCEED INTO R28 ROAD LEADING TO VEREENIGING, THEN TURN RIGHT INTO A PRIVATE ROAD PASSING HILLSHAVEN, DROP OFF AND PICK UP, THEN PROCEED INTO D1520 ROAD, TURN LEFT INTO A PRIVATE ROAD LEADING TO ELISBURG MINE TAXI RANK. DROP OFF AND LOAD AND RETURN THE SAME ROUTE.
- 7.1.1.1 WESTONARIA MAIN TAXI RANK (DAVIES STREET) (Origin), LEEUDOORN MINE TAXI RANK (Destination) -GPWRDMGWTS0512(1000VO1001GY00050399)FROM WESTONARIA DAVIES STREET MAIN RANK, LOAD, TURN LEFT INTO PRESIDENT STEIN STREET, PROCEED AND TURN RIGHT INTO VAN BIEBEEK STREET, TURN RIGHT INTO JAN BLIGNAUT ROAD, PROCEED AND JOIN N12 LEADING TO POTCEFSTROOM, THEN TURN LEFT INTO A PRIVATE ROAD, DROP OFF AND LOAD, PROCEED PASS GLENHARVIE, THEN TURN RIGHT INTO A PRIVATE ROAD LEADING TO LEEUDORN MINE TAXI RANK, DROP OFF AND LOAD AND RETURN THE SAME ROUTE
- 7.1.1.1 BEKKERSDAL MAIN TAXI RANK KHOMO-EA-HLABA (Origin), WESTERN AREAS MINE MAIN TAXI RANK (Destination) - GPWRDMGWTS0538(1000VO1001GV00050401)FROM BEKKERSDAL MAIN TAXI RANK, LOAD, TURN LEFT INTO KHOMO-EA-HLABA STREET, TURN LEFT INTO R28, PROCEED PAST SIMUNYE SETTLEMENT, TURN LEFT INTO N12, THEN TURN RIGHT INTO PRIVATE ROAD LEADING TO WESTERN AREAS MINE TAXI RANK, DROP OFF AND LOAD. AND RETURN THE SAME ROUTE
- 7.1.1.1 WESTONARIA MAIN TAXI RANK (DAVIES STREET) (Origin), POORTJIE MAIN TAXI RANK (Destination) -GPWRDMGWTS0515(1000VO1001H000050400)FROM WESTONARIA DAVIES STREET RANK, LOAD, PROCEED INTO PRESIDENT STREET, PROCEED INTO NEPTUNUS STREET, THEN TURN RIGHT INTO R28, PROCEED PASS FOUR WAY STOP, ALONG R28 DROP OFF, PROCEED TO ENGEN GARAGE DROP OFF AND PICK UP, PROCEED TO JACHFONTEIN, DROP OFF AND PICK UP, PROCEED AND TURN LEFT INTO A ROAD LEADING TO POORTJIE MAIN RANK, DROP OFF AND LOAD AND RETURN THE SAME ROUTE
- 7.1.1.1 BEKKERSDAL MAIN TAXI RANK KHOMO-EA-HLABA (Origin), RANDFONTEIN STATION MAIN TAXI RANK (Destination) - GPWRDMGWTS0525(1000141001G110050398)FROM KHOMO-EA-HLABA STREET, LOAD, TURN RIGHT INTO R28 TO RANDFONTEIN, PROCEED TO PELZVALLEY ROAD, DROP OFF AND PICK UP ALONG THE ROAD, PROCEED TO SEGAETSHO ROAD, DROP OFF AND PICK UP, PROCEED TO NGQONYELA STREET, DROP OFF AND PICK UP, PROCEED TO FOUR WAY STOP, DROP OFF, PROCEED TO RANDFONTEIN MAIN REEF ROAD, TURN LEFT INTO TWEEDE STREET, AND TURN RIGHT INTO VILLAGE STREET, DROP OFF, PROCEED TO SUTHERLAND STREET, TURN LEFT AND ENTER RANDFONTEIN STATION MAIN TAXI RANK, DROP OFF AND LOAD AND RETURN SAME ROUTE.
- 7.1.1.1 BEKKERSDAL MAIN TAXI RANK KHOMO-EA-HLABA (Origin), JOHANNESBURG WANDERES MAIN RANK (Destination) - GPWRDMGWTS0524(1000141001H600050394)FROM BEKKERSDAL TAXI RANK, LOAD, PROCEED INTO KHOMO-EA-HLABA STREET, PROCEED PASS BEKKERSDAL WEST CLINIC UNTIL STOP SIGN, TURN RIGHT INTO R28. AT THE FOUR-WAY STOP, TURN LEFT INTO N12, PROCEED PASS ZUURBEKOM GARAGE, DROP OFF AND PICK UP, PROCEED TO LENZ N12 ROBOT, DROP OFF ALONG THE ROAD, PROCEED PASS THE SOWETO TURN-OFF, PROCEED ON N12, TURN LEFT INTO M2 EAST AND THEN TURN INTO RISSIK STREET. TURN RIGHT INTO BREE STREET AND THEN TURN LEFT INTO WANDERERS STREET, PROCEED AND ENTER WANDERES TAXI RANK. DROP OFF AND LOAD AND BACK THE SAME ROUTE.

- 7.1.1.1 WESTONARIA MAIN TAXI RANK (FORGES STREET) (Origin), RANDFONTEIN STATION MAIN TAXI RANK (Destination) - GPWRDMGWTS0501(1001GT1001G110050397)FROM WESTONARIA FORBES STREET MAIN TAXI RANK, LOAD, PROCEED INTO FORBES STREET, PROCEED INTO BOTHA STREET, PROCEED TO EDWARD STREET, PROCEED INTO R28, DROP-OFF AND LOAD NEXT TO SEGAETSHO ROAD, PROCEED TO NGQONYELA STREET, DROP -OFF AND PICK UP, PROCEED TO FOUR WAYS STOP, DROP OFF, PROCEED TO RANDFONTEIN MAIN REEF ROAD AND THEN TURN LEFT INTO TWEEDE STREET, TURN RIGHT INTO VILLAGE STREET, DROP OFF, PROCEED TO SUTHERLAND STREET, TURN RIGHT INTO RANDFONTEIN STATION MAIN TAXI RANK, DROP OFF AND LOAD. RETURN THE SAME ROUTE
- 7.1.1.1 BEKKERSDAL MAIN TAXI RANK KHOMO-EA-HLABA (Origin), MACHAENENG TAXI RANK (Destination) -GPWRDMGWTS0547(1000141001H800050395)FROM BEKKERSDAL TAXI RANK, LOAD, TURN LEFT INTO KHOMO-EA-HLABA STREET, PROCEED AND TURN LEFT INTO R28 TO VEREENIGING, PROCEED AND PASS THE JHB-POTCH FOUR-WAY STOP. PROCEED ON R28 AND TURN LEFT INTO GOLDEN HIGHWAY, AND TURN RIGHT INTO EVATON. COLLECT HAWKERS FROM THE FOLLOWING ADDRESS – 293 AVENDAL RD, 276 BATES ROAD, 293 WEST ROAD, 380 AVONDAL ROAD, 277 AVONDAL RD BACK THE SAME ROUTE
- 7.1.1.1 BEKKERSDAL MAIN TAXI RANK KHOMO-EA-HLABA (Origin), CARLETONVILLE MAIN TAXI RANK (Destination) -GPWRDMGWTS0529(10001410000M10050393)FROM BEKKERSDAL TAXI RANK ON KHOMO-EA-HLABA STREET, LOAD, TURN LEFT INTO R28, PROCEED PAST SIMUNYE SETTLEMENT UNTIL FOURWAY STOP (JOHANNESBURG-POTCHEFSTROOM). TURN RIGHT INTO N12 WEST, PROCEED AND TURN RIGHT INTO R501, PROCEED TO COROBRICK, DROP OFF, PROCEED TO EAST-DRIEFONTEIN ROAD, DROP OFF, PROCEED TO WEST-DRIEFONTEIN ROAD, DROP OFF, PROCEED TO FOURWAY STOP, TURN RIGHT INTO AGNEW ROAD, PROCEED OVER RAILWAY LINE INTO AGATE STREET, PROCEED PASS ANNAN ROAD, THEN TURN INTO ONXY AVENUE, AND THEN TURN LEFT INTO CARLETONVILLE TAXI RANK, DROP OFF AND LOAD AND BACK THE SAME ROUTE
- 7.1.1.2 BEKKERSDAL MAIN TAXI RANK KHOMO-EA-HLABA (Origin), WESTERN AREAS MINE MAIN TAXI RANK (Destination) - GPWRDMGWTS0517(1000141001GV00050391)FROM BEKKERSDAL MAIN RANK KHOMO-EA-HLABA STREET, LOAD,TURN LEFT INTO R28 PROCEED, PROCEED PAST SIMUNYE SETTLEMENT, PROCEED TO FOUR WAY STOP, DROP OFF AND LOAD THEN TURN LEFT INTO N12, THEN TURN RIGHT INTO A PRIVATE ROAD LEADING STRAIGHT TO WESTERN AREAS MINE TAXI RANK, DROP OFF AND LOAD AND RETURN THE SAME ROUTE
- 7.1.1.2 BEKKERSDAL MAIN TAXI RANK KHOMO-EA-HLABA (Origin), LENASIA & BARA MAIN TAXI RANK (STATRADE ROUTE MALL) (Destination) - GPWRDMGWTS0521(1000141001H200050390)FROM BEKKERSDAL MAIN RANK, RIGHT INTO KHOMO-EA-HLABA STREET, LOAD, THEN TURN LEFT INTO R28, THEN TURN LEFT INTO N12 LEADING TO JOHANNESBURG, THEN TURN RIGHT INTO R558 LEADING TO LENASIA, THEN TURN LEFT AND PROCEED OVER THE RAILWAY CROSSING, PROCEED TO MAIN RANK TRADE ROUTE MALL, DROP OFF, THEN BACK TO N12 LEADING TO JOHANNESBURG, THEN TURN LEFT INTO OLD POTCHEFSTROOM ROAD, STRAIGHT, PASS PROTEA GARDENS MALL, DROP OFF, PROCEED TO MOROKA POLICE STATION, DROP OFF ALONG THE ROAD, PROCEED TO PIMVILLE, DROP OFF, PROCEED TO BARAGWANATH TAXI RANK, DROP OFF AND LOAD AND RETURN THE SAME ROUTE.
- 7.1.1.2 BEKKERSDAL MAIN TAXI RANK KHOMO-EA-HLABA (Origin), WESTONARIA MAIN TAXI RANK (EDWARD STREET) (Destination) - GPWRDMGWTS0505(1000141001GU00050392)FROM BEKKERSDAL MAIN TAXI RANK, LOAD, TURN RIGHT INTO KHOMO-EA-HLABA STREET, PROCEED AND TURN LEFT INTO R28, PROCEED AND TURN RIGHT INTO VAN DER BEIJL STREET. DROP OFF AND PICK UP, PROCEED TO GRINAKER, DROP OFF AND PICK UP, THEN TURN LEFT TO RAILWAY CROSSING, THEN TURN RIGHT INTO INDUSTRIAL AREA INTO DARFCALL STREET, PROCEED AND TURN LEFT INTO EDWARD AVENUE, PROCEED AND TURN RIGHT INTO THE WESTONARIA EDWARD STREET TAXI RANK. DROP OFF AND LOAD.

RETURN THE SAM EROUTE

ALTERNATIVELY: FROM R28, DROP OFF AT REAKAGA ROAD, PROCEED AND TURN BACK INTO EDWARD STREET, PROCEED ON EDWARD AND DROP OFF ALONG THE ROAD, PROCEED UNTIL YOU EBTER THE WESTONARION EDWARD STREET TAXI RANK

RETURN: TURN RIGHT INTO FORBES STREET, TURN LEFT INTO BOTHA STREET, TURN RIGHT INTO EDWARD STREET, AND PROCEED THROUGH THE SAME ROUTE TO BEKKERSDAL MAIN TAXI RANK.

7.1.1.2 BEKKERSDAL MAIN TAXI RANK KHOMO-EA-HLABA (Origin), COOKE 1, 2,3 & DOORNKOP MINE TAXI RANK (Destination) - GPWRDMGWTS0530(1000141001HA10050389)FROM BEKKERSDAL MAIN RANK, LOAD, TURN LEFT INTO KHOMO-EA-HLABA STREET, TURN LEFT INTO PANYA-PANYA STREET, THEN PROCEED TOWARDS THE NORTH-WEST, EXIT INTO THE ROAD BETWEEN R28 & R559, THEN TURN RIGHT INTO COOKE 2 MINE RANK, DROP OFF AND LOAD, PROCEED TO COOKE 3 MINE RANK, DROP OFF AND LOAD, PROCEED TO COOKE 1 MINE RANK, DROP OFF AND LOAD, RETURN BACK TO R559, PROCEED AND TURN LEFT INTO R558, PROCEED AND RETURN THE SAME ROUTE TO BEKKERSDAL

- 7.1.1.2 BEKKERSDAL MAIN TAXI RANK KHOMO-EA-HLABA (Origin), ELISBURG MINE TAXI RANK (Destination) -GPWRDMGWTS0537(1000141001GW00050386)FROM BEKKERSDAL MAIN RANK, LOAD, TURN LEFT INTO KHOMO-EA-HLABA STREET, PROCEED AND TURN LEFT INTO R28,TURN RIGHT INTO N12, PROCEED STRAIGHT UNTIL TURNING RIGHT INTO ROAD PASSING HILLSHAVEN, TURN LEFT INTO ROAD LEADING TO ELISBURG MINE TAXI RANK, DROP OFF AND LOAD AND RETURN BACK TO BEKKERSDAL PASS WESTONARIA
- 7.1.1.2 BEKKERSDAL MAIN TAXI RANK KHOMO-EA-HLABA (Origin), LERATON HOSPITAL TAXI RANK (Destination) -GPWRDMGWTS0531(1000141001H910050388)FROM BEKKERSDAL MAIN RANK, LOAD, TURN LEFT INTO KHOMO-EA-HLABA STREET, TURN LEFT INTO PANYA-PANYA STREET, PROCEED TO THE NORTH WEST EXIT, TURN RIGHT INTO THE ROAD BETWEEN R28 & R558, THEN STRAIGHT AND TURN LEFT INTO R559. THEN STRAIGHT AND PASS A FOURWAY STOP, AND LEFT INTO LERATONG HOSPITAL MAIN TAXI RANK, DROP OFF AND LOAD. AND RETURN SAME ROUTE
- 7.1.1.2 BEKKERSDAL MAIN TAXI RANK KHOMO-EA-HLABA (Origin), VENTERSPOST AND TOWNSHIP PICK UP POINT NEXT TO POST OFFICE (Destination) - GPWRDMGWTS0532(1000141001H100050387)FROM BEKKERSDAL MAIN RANK, LOAD, TURN LEFT INTO KHOMO-EA-HLABA STREET, PROCEED STRAIGHT AND PASS THE R28, TURN RIGHT INTO A ROAD LEADING TO VENTERSPOST, PROCEED AND DROP OFF AT STOP SIGN, TURN RIGHT INTO VENTERSPOST PRIVATE ROAD, PROCEED AND ENTER VENTERSPOST TOWNSHIP TEMPORARY TAXI RANK NEXT TO POST OFFICE, DROP OFF AND LOAD. RETURN BACK THE SAME ROUTE
- 7.1.1.2 BEKKERSDAL MAIN TAXI RANK KHOMO-EA-HLABA (Origin), CARLETONVILLE MAIN TAXI RANK (Destination) -GPWRDMGWTS0535(10001410000M10050385)FROM BEKKERSDAL MAIN RANK, LOAD, TURN LEFT INTO KHOMO-EA-HLABA STREET, PROCEED AND TURN LEFT INTO R28, PROCEED TILL FOUR-WAY STOP (JHB-POTCH), TURN RIGHT INTO N12 WEST, PROCEED AND TURN RIGHT INTO R501, PROCEED UNTIL FOUR-WAY STOP, TURN RIGHT INTO ADNEW STREET, PROCEED OVER RAILWAY LINE INTO AGATE STREET, PROCEED ACROSS ANNAN ROAD, PROCEED INTO ONXY AVENUE, THEN TURN LEFT INTO CARLETONVILLE TAXI RANK, DROP OFF AND LOAD AND BACK THE SAME ROUTE
- 7.1.1.2 BEKKERSDAL MAIN TAXI RANK KHOMO-EA-HLABA (Origin), LEEUDOORN MINE TAXI RANK (Destination) -GPWRDMGWTS0533(1000141001GY00050382)FROM BEKKERSDAL MAIN RANK, LOAD, TURN LEFT INTO KHOMO-EA-HLABA STREET, PROCEED AND TURN LEFT INTO R28, THEN TURN RIGHT INTO N12, TURN LEFT INTO PRIVATE ROAD PASSING GLENHARVIE, THEN TURN RIGHT INTO LEEUDORN MINE TAXI RANK, DROP OFF AND LOAD. AND RETURN SAME ROUTE
- 7.1.1.2 BEKKERSDAL MAIN TAXI RANK KHOMO-EA-HLABA (Origin), KLOOF MINE TAXI RANK (Destination) -GWRDMGWTS0536(1000141001GX00050384)FROM BEKKERSDAL MAIN RANK, LOAD, TURN LEFT INTO KHOMO-EA-HLABA STREET, PROCEED AND TURN LEFT INTO R28, TURN RIGHT INTO N12, THEN TURN LEFT INTO ROAD PASSING GLENHARVIE, THEN TURN LEFT INTO PRIVATE ROAD LEADING STRAIGHT TO KLOOF MINE TAXI RANK, DROP OFF AND LOAD AND RETURN BACK SAME ROUTE
- 7.1.1.3 BEKKERSDAL MAIN TAXI RANK KHOMO-EA-HLABA (Origin), LIBANON MINE TAXI RANK (Destination) -GPWRDMGWTS0534(1000141001GZ00050383)FROM BEKEKRSDAL MAIN RANK, LOAD, TURN LEFT INTO KHOMO-EA-HLABA STREET, PROCEED AND TURN LEFT INTO R28, TURN RIGHT INTO VANDERBIJL STREET, TURN LEFT AND PROCEED OVER RAILWAY LINE, TURN RIGHT INTO BRIDGES STREET, THEN PROCEED STRAIGHT TO LIBANON MINE TAXI RANK, DROP OFF AND LOAD RETURN USING SAME ROUTE BACK TO BEKKERSDAL
- 7.1.1.3 WESTONARIA MAIN TAXI RANK (DAVIES STREET) (Origin), WESTERN AREAS MINE MAIN TAXI RANK (Destination) - GPWRDMGWTS0508(1000141001GV00050381)FROM WESTONARIA DAVIES STREET RANK, LOAD, PROCEED INTO PRESIDENT STREET, PROCEED INTO VAN RIEBECK STREET, PROCEED INTO NEPTUNUS STREET, THEN TURN RIGHT INTO R28, PROCEED AND TURN LEFT INTO N12, THEN TURN RIGHT INTO A PRIVATE ROAD LEADING STRAIGHT TO WESTERN AREAS MINE TAXI RANK, DROP OFF AND LOAD AND RETURN THE SAME ROUTE.

- 7.1.1.3 BEKKERSDAL MAIN TAXI RANK KHOMO-EA-HLABA (Origin), POORTJIE MAIN TAXI RANK (Destination) -GPWRDMGWTS0516(1000141001H000050380)FROM BEKKERSDAL MAIN RANK KHOMO-EA-HLABA STREET, LOAD, TURN LEFT INTO R28, PROCEED PAST SIMUNYE SETTLEMENT, PROCEED PASS FOUR WAY STOP, PROCEED ALONG R28 TO ENGEN GARAGE, DROP OFF AND PICK UP, THEN PROCEED STRAIGHT ALONG A ROAD LEADING TO VEREENIGING THEN TURN LEFT INTO A ROAD LEADING TO POORTJIE TAXI RANK, DROP OFF AND LOAD AND RETURN THE SAME ROUTE.
- 7.1.1.3 BEKKERSDAL MAIN TAXI RANK KHOMO-EA-HLABA (Origin), LIBANON MINE TAXI RANK (Destination) -GPWRDMGWTS0513(1001H51001GZ00050376)FROM BEKEKRSDAL MAIN RANK, LOAD, TURN LEFT INTO KHOMO-EA-HLABA STREET, PROCEED TO R28 ROAD,TURN LEFT INTO R28, TURN RIGHT INTO VANDERBIJL STREET, TURN LEFT AND PROCEED OVER THE RAIL-WAY CROSSING,THEN TURN RIGHT AND LEFT THEN PROCEED STRAIGHT AND TURN RIGHT INTO BRIDGES STREET, PROCEED STRAIGHT TO LIBANON MINE TAXI RANK, DROP OFF AND LOAD RETURN USING SAME ROUTE BACK TO BEKKERSDAL
- 7.1.1.3 BEKKERSDAL MAIN TAXI RANK KHOMO-EA-HLABA (Origin), ELISBURG MINE TAXI RANK (Destination) -GPWRDMGWTS0518(1000141001GW00050379)FROM BEKKERSDAL MAIN RANK INTO KHOMO-EA-HLABA STREET, LOAD; PROCEED TO R28 ROAD, TURN LEFT INTO R28, THEN PROCEED STRAIGHT AND CROSS THE FOUR WAY STOP, DROP OFF AND PICK UP, THEN TURN RIGHT INTO A ROAD WHICH PASSES HILLSHAVEN, THEN TURN LEFT INTO A ROAD LEADING TOWARD THE MINE AND TURN LEFT INTO A PRIVATE MINE ROAD LEADING TO ELISBURG MINE RANK AND RETURN THE SAME ROUTE

1) AOGPGP0110159 2) M.C MTETO 6507225742087 8	3) 1592 THUTHUKANI STREET, SIMUNYE LOCATION EXT 5, WESTONARIA, 1779 GREATER
4) not available New OL	WESTONARIA TRANSPORT SERVICES 5) 1 x 13 (Seating)
6)	Gazette Number: WR30 (18 Apr 2012)

- 7.1.) Proposed List of Routes
- 7.1.1.) Minibus taxi-type service
- 7.1.1.1. BEKKERSDAL MAIN TAXI RANK KHOMO-EA-HLABA (Origin), ELISBURG MINE TAXI RANK (Destination) -GPWRDMGWTS0518(1000141001GW00050379)FROM BEKKERSDAL MAIN RANK INTO KHOMO-EA-HLABA STREET, LOAD; PROCEED TO R28 ROAD, TURN LEFT INTO R28, THEN PROCEED STRAIGHT AND CROSS THE FOUR WAY STOP, DROP OFF AND PICK UP, THEN TURN RIGHT INTO A ROAD WHICH PASSES HILLSHAVEN, THEN TURN LEFT INTO A ROAD LEADING TOWARD THE MINE AND TURN LEFT INTO A PRIVATE MINE ROAD LEADING TO ELISBURG MINE RANK AND RETURN THE SAME ROUTE
- 7.1.1.2. BEKKERSDAL MAIN TAXI RANK KHOMO-EA-HLABA (Origin), POORTJIE MAIN TAXI RANK (Destination) -GPWRDMGWTS0516(1000141001H000050380)FROM BEKKERSDAL MAIN RANK KHOMO-EA-HLABA STREET, LOAD, TURN LEFT INTO R28, PROCEED PAST SIMUNYE SETTLEMENT, PROCEED PASS FOUR WAY STOP, PROCEED ALONG R28 TO ENGEN GARAGE, DROP OFF AND PICK UP, THEN PROCEED STRAIGHT ALONG A ROAD LEADING TO VEREENIGING THEN TURN LEFT INTO A ROAD LEADING TO POORTJIE TAXI RANK, DROP OFF AND LOAD AND RETURN THE SAME ROUTE.
- 7.1.1.3. BEKKERSDAL MAIN TAXI RANK KHOMO-EA-HLABA (Origin), LIBANON MINE TAXI RANK (Destination) -GPWRDMGWTS0513(1001H51001GZ00050376)FROM BEKEKRSDAL MAIN RANK, LOAD, TURN LEFT INTO KHOMO-EA-HLABA STREET, PROCEED TO R28 ROAD, TURN LEFT INTO R28, TURN RIGHT INTO VANDERBIJL STREET, TURN LEFT AND PROCEED OVER THE RAIL-WAY CROSSING, THEN TURN RIGHT AND LEFT THEN PROCEED STRAIGHT AND TURN RIGHT INTO BRIDGES STREET, PROCEED STRAIGHT TO LIBANON MINE TAXI RANK, DROP OFF AND LOAD RETURN USING SAME ROUTE BACK TO BEKKERSDAL
- 7.1.1.4. WESTONARIA MAIN TAXI RANK (DAVIES STREET) (Origin), WESTERN AREAS MINE MAIN TAXI RANK (Destination) - GPWRDMGWTS0508(1000141001GV00050381)FROM WESTONARIA DAVIES STREET RANK, LOAD, PROCEED INTO PRESIDENT STREET, PROCEED INTO VAN RIEBECK STREET, PROCEED INTO NEPTUNUS STREET, THEN TURN RIGHT INTO R28, PROCEED AND TURN LEFT INTO N12, THEN TURN RIGHT INTO A PRIVATE ROAD LEADING STRAIGHT TO WESTERN AREAS MINE TAXI RANK, DROP OFF AND LOAD AND RETURN THE SAME ROUTE.

- 7.1.1.5. BEKKERSDAL MAIN TAXI RANK KHOMO-EA-HLABA (Origin), LEEUDOORN MINE TAXI RANK (Destination) -GPWRDMGWTS0533(1000141001GY00050382)FROM BEKKERSDAL MAIN RANK, LOAD, TURN LEFT INTO KHOMO-EA-HLABA STREET, PROCEED AND TURN LEFT INTO R28, THEN TURN RIGHT INTO N12, TURN LEFT INTO PRIVATE ROAD PASSING GLENHARVIE, THEN TURN RIGHT INTO LEEUDORN MINE TAXI RANK, DROP OFF AND LOAD. AND RETURN SAME ROUTE
- 7.1.1.6. BEKKERSDAL MAIN TAXI RANK KHOMO-EA-HLABA (Origin), LIBANON MINE TAXI RANK (Destination) -GPWRDMGWTS0534(1000141001GZ00050383)FROM BEKEKRSDAL MAIN RANK, LOAD, TURN LEFT INTO KHOMO-EA-HLABA STREET, PROCEED AND TURN LEFT INTO R28, TURN RIGHT INTO VANDERBIJL STREET, TURN LEFT AND PROCEED OVER RAILWAY LINE, TURN RIGHT INTO BRIDGES STREET, THEN PROCEED STRAIGHT TO LIBANON MINE TAXI RANK, DROP OFF AND LOAD RETURN USING SAME ROUTE BACK TO BEKKERSDAL
- 7.1.1.7. BEKKERSDAL MAIN TAXI RANK KHOMO-EA-HLABA (Origin), KLOOF MINE TAXI RANK (Destination) -GWRDMGWTS0536(1000141001GX00050384)FROM BEKKERSDAL MAIN RANK, LOAD, TURN LEFT INTO KHOMO-EA-HLABA STREET, PROCEED AND TURN LEFT INTO R28, TURN RIGHT INTO N12, THEN TURN LEFT INTO ROAD PASSING GLENHARVIE, THEN TURN LEFT INTO PRIVATE ROAD LEADING STRAIGHT TO KLOOF MINE TAXI RANK, DROP OFF AND LOAD AND RETURN BACK SAME ROUTE
- 7.1.1.8. BEKKERSDAL MAIN TAXI RANK KHOMO-EA-HLABA (Origin), CARLETONVILLE MAIN TAXI RANK (Destination) -GPWRDMGWTS0535(10001410000M10050385)FROM BEKKERSDAL MAIN RANK, LOAD, TURN LEFT INTO KHOMO-EA-HLABA STREET, PROCEED AND TURN LEFT INTO R28, PROCEED TILL FOUR-WAY STOP (JHB-POTCH), TURN RIGHT INTO N12 WEST, PROCEED AND TURN RIGHT INTO R501, PROCEED UNTIL FOUR-WAY STOP, TURN RIGHT INTO ADNEW STREET, PROCEED OVER RAILWAY LINE INTO AGATE STREET, PROCEED ACROSS ANNAN ROAD, PROCEED INTO ONXY AVENUE, THEN TURN LEFT INTO CARLETONVILLE TAXI RANK, DROP OFF AND LOAD AND BACK THE SAME ROUTE
- 7.1.1.9. BEKKERSDAL MAIN TAXI RANK KHOMO-EA-HLABA (Origin), ELISBURG MINE TAXI RANK (Destination) -GPWRDMGWTS0537(1000141001GW00050386)FROM BEKKERSDAL MAIN RANK, LOAD, TURN LEFT INTO KHOMO-EA-HLABA STREET, PROCEED AND TURN LEFT INTO R28,TURN RIGHT INTO N12, PROCEED STRAIGHT UNTIL TURNING RIGHT INTO ROAD PASSING HILLSHAVEN, TURN LEFT INTO ROAD LEADING TO ELISBURG MINE TAXI RANK, DROP OFF AND LOAD AND RETURN BACK TO BEKKERSDAL PASS WESTONARIA
- 7.1.1.1 BEKKERSDAL MAIN TAXI RANK KHOMO-EA-HLABA (Origin), VENTERSPOST AND TOWNSHIP PICK UP POINT NEXT TO POST OFFICE (Destination) - GPWRDMGWTS0532(1000141001H100050387)FROM BEKKERSDAL MAIN RANK, LOAD, TURN LEFT INTO KHOMO-EA-HLABA STREET, PROCEED STRAIGHT AND PASS THE R28, TURN RIGHT INTO A ROAD LEADING TO VENTERSPOST, PROCEED AND DROP OFF AT STOP SIGN, TURN RIGHT INTO VENTERSPOST PRIVATE ROAD, PROCEED AND ENTER VENTERSPOST TOWNSHIP TEMPORARY TAXI RANK NEXT TO POST OFFICE, DROP OFF AND LOAD. RETURN BACK THE SAME ROUTE
- 7.1.1.1 BEKKERSDAL MAIN TAXI RANK KHOMO-EA-HLABA (Origin), LERATON HOSPITAL TAXI RANK (Destination) -GPWRDMGWTS0531(1000141001H910050388)FROM BEKKERSDAL MAIN RANK, LOAD, TURN LEFT INTO KHOMO-EA-HLABA STREET, TURN LEFT INTO PANYA-PANYA STREET, PROCEED TO THE NORTH WEST EXIT, TURN RIGHT INTO THE ROAD BETWEEN R28 & R558, THEN STRAIGHT AND TURN LEFT INTO R559. THEN STRAIGHT AND PASS A FOURWAY STOP, AND LEFT INTO LERATONG HOSPITAL MAIN TAXI RANK, DROP OFF AND LOAD. AND RETURN SAME ROUTE
- 7.1.1.1 BEKKERSDAL MAIN TAXI RANK KHOMO-EA-HLABA (Origin), COOKE 1, 2,3 & DOORNKOP MINE TAXI RANK (Destination) - GPWRDMGWTS0530(1000141001HA10050389)FROM BEKKERSDAL MAIN RANK, LOAD, TURN LEFT INTO KHOMO-EA-HLABA STREET, TURN LEFT INTO PANYA-PANYA STREET, THEN PROCEED TOWARDS THE NORTH-WEST, EXIT INTO THE ROAD BETWEEN R28 & R559, THEN TURN RIGHT INTO COOKE 2 MINE RANK, DROP OFF AND LOAD, PROCEED TO COOKE 3 MINE RANK, DROP OFF AND LOAD, PROCEED TO COOKE 1 MINE RANK, DROP OFF AND LOAD, RETURN BACK TO R559, PROCEED AND TURN LEFT INTO R558, PROCEED AND RETURN THE SAME ROUTE TO BEKKERSDAL
- 7.1.1.1 BEKKERSDAL MAIN TAXI RANK KHOMO-EA-HLABA (Origin), LENASIA & BARA MAIN TAXI RANK (STATRADE ROUTE MALL) (Destination) - GPWRDMGWTS0521(1000141001H200050390)FROM BEKKERSDAL MAIN RANK, RIGHT INTO KHOMO-EA-HLABA STREET, LOAD, THEN TURN LEFT INTO R28, THEN TURN LEFT INTO N12 LEADING TO JOHANNESBURG, THEN TURN RIGHT INTO R558 LEADING TO LENASIA, THEN TURN LEFT AND

PROCEED OVER THE RAILWAY CROSSING, PROCEED TO MAIN RANK TRADE ROUTE MALL, DROP OFF, THEN BACK TO N12 LEADING TO JOHANNESBURG, THEN TURN LEFT INTO OLD POTCHEFSTROOM ROAD, STRAIGHT, PASS PROTEA GARDENS MALL, DROP OFF, PROCEED TO MOROKA POLICE STATION, DROP OFF ALONG THE ROAD, PROCEED TO PIMVILLE, DROP OFF, PROCEED TO BARAGWANATH TAXI RANK, DROP OFF AND LOAD AND RETURN THE SAME ROUTE.

- 7.1.1.1 BEKKERSDAL MAIN TAXI RANK KHOMO-EA-HLABA (Origin), WESTERN AREAS MINE MAIN TAXI RANK (Destination) - GPWRDMGWTS0517(1000141001GV00050391)FROM BEKKERSDAL MAIN RANK KHOMO-EA-HLABA STREET, LOAD,TURN LEFT INTO R28 PROCEED, PROCEED PAST SIMUNYE SETTLEMENT, PROCEED TO FOUR WAY STOP, DROP OFF AND LOAD THEN TURN LEFT INTO N12, THEN TURN RIGHT INTO A PRIVATE ROAD LEADING STRAIGHT TO WESTERN AREAS MINE TAXI RANK, DROP OFF AND LOAD AND RETURN THE SAME ROUTE
- 7.1.1.1 BEKKERSDAL MAIN TAXI RANK KHOMO-EA-HLABA (Origin), WESTONARIA MAIN TAXI RANK (EDWARD STREET) (Destination) - GPWRDMGWTS0505(1000141001GU00050392)FROM BEKKERSDAL MAIN TAXI RANK, LOAD, TURN RIGHT INTO KHOMO-EA-HLABA STREET, PROCEED AND TURN LEFT INTO R28, PROCEED AND TURN RIGHT INTO VAN DER BEIJL STREET. DROP OFF AND PICK UP, PROCEED TO GRINAKER, DROP OFF AND PICK UP, THEN TURN LEFT TO RAILWAY CROSSING, THEN TURN RIGHT INTO INDUSTRIAL AREA INTO DARFCALL STREET, PROCEED AND TURN LEFT INTO EDWARD AVENUE, PROCEED AND TURN RIGHT INTO THE WESTONARIA EDWARD STREET TAXI RANK. DROP OFF AND LOAD.

RETURN THE SAM EROUTE

ALTERNATIVELY: FROM R28, DROP OFF AT REAKAGA ROAD, PROCEED AND TURN BACK INTO EDWARD STREET, PROCEED ON EDWARD AND DROP OFF ALONG THE ROAD, PROCEED UNTIL YOU EBTER THE WESTONARION EDWARD STREET TAXI RANK

RETURN: TURN RIGHT INTO FORBES STREET, TURN LEFT INTO BOTHA STREET, TURN RIGHT INTO EDWARD STREET, AND PROCEED THROUGH THE SAME ROUTE TO BEKKERSDAL MAIN TAXI RANK.

- 7.1.1.1 BEKKERSDAL MAIN TAXI RANK KHOMO-EA-HLABA (Origin), CARLETONVILLE MAIN TAXI RANK (Destination) -GPWRDMGWTS0529(10001410000M10050393)FROM BEKKERSDAL TAXI RANK ON KHOMO-EA-HLABA STREET, LOAD, TURN LEFT INTO R28, PROCEED PAST SIMUNYE SETTLEMENT UNTIL FOURWAY STOP (JOHANNESBURG-POTCHEFSTROOM). TURN RIGHT INTO N12 WEST, PROCEED AND TURN RIGHT INTO R501, PROCEED TO COROBRICK, DROP OFF, PROCEED TO EAST-DRIEFONTEIN ROAD, DROP OFF, PROCEED TO WEST-DRIEFONTEIN ROAD, DROP OFF, PROCEED TO FOURWAY STOP, TURN RIGHT INTO AGNEW ROAD, PROCEED OVER RAILWAY LINE INTO AGATE STREET, PROCEED PASS ANNAN ROAD, THEN TURN INTO ONXY AVENUE, AND THEN TURN LEFT INTO CARLETONVILLE TAXI RANK, DROP OFF AND LOAD AND BACK THE SAME ROUTE
- 7.1.1.1 BEKKERSDAL MAIN TAXI RANK KHOMO-EA-HLABA (Origin), JOHANNESBURG WANDERES MAIN RANK (Destination) - GPWRDMGWTS0524(1000141001H600050394)FROM BEKKERSDAL TAXI RANK, LOAD, PROCEED INTO KHOMO-EA-HLABA STREET, PROCEED PASS BEKKERSDAL WEST CLINIC UNTIL STOP SIGN, TURN RIGHT INTO R28. AT THE FOUR-WAY STOP, TURN LEFT INTO N12, PROCEED PASS ZUURBEKOM GARAGE, DROP OFF AND PICK UP, PROCEED TO LENZ N12 ROBOT, DROP OFF ALONG THE ROAD, PROCEED PASS THE SOWETO TURN-OFF, PROCEED ON N12, TURN LEFT INTO M2 EAST AND THEN TURN INTO RISSIK STREET. TURN RIGHT INTO BREE STREET AND THEN TURN LEFT INTO WANDERERS STREET, PROCEED AND ENTER WANDERES TAXI RANK. DROP OFF AND LOAD AND BACK THE SAME ROUTE.
- 7.1.1.1 BEKKERSDAL MAIN TAXI RANK KHOMO-EA-HLABA (Origin), MACHAENENG TAXI RANK (Destination) -GPWRDMGWTS0547(1000141001H800050395)FROM BEKKERSDAL TAXI RANK, LOAD, TURN LEFT INTO KHOMO-EA-HLABA STREET, PROCEED AND TURN LEFT INTO R28 TO VEREENIGING, PROCEED AND PASS THE JHB-POTCH FOUR-WAY STOP. PROCEED ON R28 AND TURN LEFT INTO GOLDEN HIGHWAY, AND TURN RIGHT INTO EVATON. COLLECT HAWKERS FROM THE FOLLOWING ADDRESS – 293 AVENDAL RD, 276 BATES ROAD, 293 WEST ROAD, 380 AVONDAL ROAD, 277 AVONDAL RD BACK THE SAME ROUTE
- 7.1.1.1 WESTONARIA MAIN TAXI RANK (FORGES STREET) (Origin), RANDFONTEIN STATION MAIN TAXI RANK (Destination) - GPWRDMGWTS0501(1001GT1001G110050397)FROM WESTONARIA FORBES STREET MAIN TAXI RANK, LOAD, PROCEED INTO FORBES STREET, PROCEED INTO BOTHA STREET, PROCEED TO EDWARD STREET, PROCEED INTO R28, DROP-OFF AND LOAD NEXT TO SEGAETSHO ROAD, PROCEED TO NGQONYELA STREET, DROP -OFF AND PICK UP, PROCEED TO FOUR WAYS STOP, DROP OFF, PROCEED TO RANDFONTEIN MAIN REEF ROAD AND THEN TURN LEFT INTO TWEEDE STREET, TURN RIGHT INTO VILLAGE STREET, DROP OFF, PROCEED TO SUTHERLAND STREET, TURN RIGHT INTO RANDFONTEIN STATION MAIN TAXI RANK, DROP OFF AND LOAD.

RETURN THE SAME ROUTE

- 7.1.1.2 BEKKERSDAL MAIN TAXI RANK KHOMO-EA-HLABA (Origin), RANDFONTEIN STATION MAIN TAXI RANK (Destination) - GPWRDMGWTS0525(1000141001G110050398)FROM KHOMO-EA-HLABA STREET, LOAD, TURN RIGHT INTO R28 TO RANDFONTEIN, PROCEED TO PELZVALLEY ROAD, DROP OFF AND PICK UP ALONG THE ROAD, PROCEED TO SEGAETSHO ROAD, DROP OFF AND PICK UP, PROCEED TO NGQONYELA STREET, DROP OFF AND PICK UP, PROCEED TO FOUR WAY STOP, DROP OFF, PROCEED TO RANDFONTEIN MAIN REEF ROAD, TURN LEFT INTO TWEEDE STREET, AND TURN RIGHT INTO VILLAGE STREET, DROP OFF, PROCEED TO SUTHERLAND STREET, TURN LEFT AND ENTER RANDFONTEIN STATION MAIN TAXI RANK, DROP OFF AND LOAD AND RETURN SAME ROUTE.
- 7.1.1.2 WESTONARIA MAIN TAXI RANK (DAVIES STREET) (Origin), LEEUDOORN MINE TAXI RANK (Destination) -GPWRDMGWTS0512(1000VO1001GY00050399)FROM WESTONARIA DAVIES STREET MAIN RANK, LOAD, TURN LEFT INTO PRESIDENT STEIN STREET, PROCEED AND TURN RIGHT INTO VAN BIEBEEK STREET, TURN RIGHT INTO JAN BLIGNAUT ROAD, PROCEED AND JOIN N12 LEADING TO POTCEFSTROOM, THEN TURN LEFT INTO A PRIVATE ROAD, DROP OFF AND LOAD, PROCEED PASS GLENHARVIE, THEN TURN RIGHT INTO A PRIVATE ROAD LEADING TO LEEUDORN MINE TAXI RANK, DROP OFF AND LOAD AND RETURN THE SAME ROUTE
- 7.1.1.2 WESTONARIA MAIN TAXI RANK (DAVIES STREET) (Origin), POORTJIE MAIN TAXI RANK (Destination) -GPWRDMGWTS0515(1000VO1001H000050400)FROM WESTONARIA DAVIES STREET RANK, LOAD, PROCEED INTO PRESIDENT STREET, PROCEED INTO NEPTUNUS STREET, THEN TURN RIGHT INTO R28, PROCEED PASS FOUR WAY STOP, ALONG R28 DROP OFF, PROCEED TO ENGEN GARAGE DROP OFF AND PICK UP, PROCEED TO JACHFONTEIN, DROP OFF AND PICK UP, PROCEED AND TURN LEFT INTO A ROAD LEADING TO POORTJIE MAIN RANK, DROP OFF AND LOAD AND RETURN THE SAME ROUTE
- 7.1.1.2 BEKKERSDAL MAIN TAXI RANK KHOMO-EA-HLABA (Origin), WESTERN AREAS MINE MAIN TAXI RANK (Destination) - GPWRDMGWTS0538(1000VO1001GV00050401)FROM BEKKERSDAL MAIN TAXI RANK, LOAD, TURN LEFT INTO KHOMO-EA-HLABA STREET, TURN LEFT INTO R28, PROCEED PAST SIMUNYE SETTLEMENT, TURN LEFT INTO N12, THEN TURN RIGHT INTO PRIVATE ROAD LEADING TO WESTERN AREAS MINE TAXI RANK, DROP OFF AND LOAD. AND RETURN THE SAME ROUTE
- 7.1.1.2 WESTONARIA MAIN TAXI RANK (DAVIES STREET) (Origin), ELISBURG MINE TAXI RANK (Destination) -GPWRDMGWTS0509(1000VO1001GW00050402)FROM WESTONARIA DAVIES STREET RANK, LOAD, PROCEED INTO PRESIDENT STREET, PROCEED INTO VAN RIEBEECK STREET, PROCEED INTO NEPTUNUS STREET, THEN TURN RIGHT INTO R28, PROCEED PASS FOUR WAY STOP, DROP OFF AND PICK UP ALONG R28, PROCEED INTO R28 ROAD LEADING TO VEREENIGING, THEN TURN RIGHT INTO A PRIVATE ROAD PASSING HILLSHAVEN, DROP OFF AND PICK UP, THEN PROCEED INTO D1520 ROAD, TURN LEFT INTO A PRIVATE ROAD LEADING TO ELISBURG MINE TAXI RANK. DROP OFF AND LOAD AND RETURN THE SAME ROUTE.
- 7.1.1.2 WESTONARIA MAIN TAXI RANK (DAVIES STREET) (Origin), LENASIA & BARA STATION MAIN TAXI RANK (TRADE ROUTE MALL) (Destination) - GPWRDMGWTS0522(1000VO1001H300050403)FROM WESTONARIA DAVIES STREET RANK, LOAD, PROCEED INTO PRESIDENT STREET, PROCEED INTO VAN RIEBEECK STREET, PROCEED INTO NEPUTUNUS STREET, TURN RIGHT INTO R28, THEN LEFT INTO N12, PROCEED TO ZUURBEKOM GARAGE, DROP OFF AND LOAD, PROCEED INTO R558, LEADING TO LENASIA, PROCEED OVER THE RAILWAY CROSSING, PROCEED TO TRADE ROUTE MALL MAIN RANK, DROP OFF BACK, RETURN BACK TO N12 LEADING TO JOHANNESBURG, THEN TURN LEFT INTO OLD POTCHEFSTROOM ROAD, PROCEED TO PROTEA GARDEN MALL, DROP OFF, PROCEED TO MOROKA POLICE STATION, DROP OFF ALONG THE ROAD, PROCEED TO PIMVILLE, DROP OFF ALONG THE ROAD, PROCEED TO BARAGWANATH TAXI RANK, DROP OFF AND LOAD.

AND RETURN THE SAME ROUTE

7.1.1.2 WESTONARIA MAIN TAXI RANK (DAVIES STREET) (Origin), KLOOF MINE TAXI RANK (Destination) -GPWRDMGWTS0510(1000VO1001GX00050404)FROM WESTONARIA DAVIES STREET TAXI RANK, LOAD, TURN LEFT INTO PRESIDENT STYN STREET, TURN RIGHT INTO VAN RIEBEECK STREET, TURN RIGHT INTO JAN BLIGNAUT STREET, THEN TURN RIGHT INTO N12 LEADING TO POTCHEFSTROOM, THEN TURN LEFT INTO A PRIVATE ROAD, DROP OFF AND PICK UP, TURN LEFT INTO BURNSKLOOF DRIVE, DROP OFF NEXT TO TOTAL GARAGE, PROCEED AND TURN LEFT INTO WATERKLOOF STREET, PROCEED PASS FOURWAY STOP, TURN RIGHT INTO BLOMSKLOOF DRIVE, PROCEED AND DROP OFF AND PICK UP AT SPAR, PROCEED AND TURN RIGHT INTO DE VILLIERSKLOOF STREET, DROP OFF, PROCEED AND TURN LEFT INTO PROTEA AVENUE, DROP OFF, TURN BACK AT PINE STREET AND RETURN ALONG PROTEA AVENUE, TURN LEFT INTO GLENHARVIE ROAD, PROCEED PASS KLOOF MINE MAIN OFFICES, PROCEED AND TURN LEFT NEXT TO THE KLOOF OLD POST OFFICES, PROCEED AND TURN RIGHT INTO THE MINE MAIN GATE, PROCEED INTO THE MINE TAXI RANK, DROP OFF AND LOAD.RETURN THE SAME ROUTE

- 7.1.1.2 WESTONARIA MAIN TAXI RANK (EDWARD STREET) (Origin), COOKE 3 MINE TAXI RANK (Destination) -GPWRDMGWTS0527(1001GU1001HB10050405)FROM WESTONARIA EDWARD STREET MAIN TAXI RANK, LOAD, TURN RIGHT FORBES STREET, PROCEED AND TURN LEFT INTO VAN REEBIEK STREET, TURN LEFT INTO NEPTUNUS STREET, TURN RIGHT INTO R28, TURN LEFT INTO N12, PROCEED PASS SIMUNYE EXT 4, TURN LEFT INTO COOK SECTION PRIVATE RD, PROCEED ACROSS RAILWAY LINE, PROCEED AND ENTER COOK 3 MINE TAXI RANK, DROP OFF AND LOAD. RETURN THE SAME ROUTE
- 7.1.1.2 WESTONARIA MAIN TAXI RANK (DAVIES STREET) (Origin), VENTERSPOST AND TOWNSHIP PICK UP POINT NEXT TO POST OFFICE (Destination) - GPWRDMGWTS0520(1001GU1001H100050406)FROM WESTONARIA FORBES RANK, LOAD, TURN LEFT INTO FORBES STREET, THEN LEFT INTO CONDRINGTON STREET, THEN RIGHT OVER THE RAILWAY CROSSING, PROCEED AND TURN LEFT INTO VANDERBIJL STREET, PROCEED STRAIGHT TO VENTERPOST MINE, DROP OFF AND LOAD, THEN PROCEED TO VENTERPOST TOWNSHIP, DROP OFF AND LOAD. AND RETURN THE SAME ROUTE.
- 7.1.1.2 WESTONARIA MAIN TAXI RANK (DAVIES STREET) (Origin), RANDFONTEIN STATION MAIN TAXI RANK (Destination) - GPWRDMGWTS0526(1001GT1001G110050407)FROM FORBES STREET TAXI RANK, LOAD, PROCEED INTO FORBES STREET, PROCEED INTO BOTHA STREET, PROCEED UP TO EDWARDS STREET, TURN RIGHT INTO R28, PROCEED TO PEZVALLEY ROAD, DROP OFF, PROCEED TO SEGAETSHO ROAD DROP OFF, PROCEED TO NGQONYELA STREET, DROP OFF, PROCEED TO FOUR-WAY STOP, DROP OFF, PROCEED TO MAIN REEF ROAD IN RANDFONTEIN, TURN LEFT INTO TWEEDE STREET, TURN RIGHT INTO VILLAGE STREET, DROP OFF, PROCEED TO SUTHERLAND STREET, TURN LEFT INTO RANDFONTEIN STATION TAXI RANK, DROP OFF AND LOAD AND RETURN THE SAME ROUTE.
- 7.1.1.3 BEKKERSDAL MAIN TAXI RANK KHOMO-EA-HLABA (Origin), LEEUDOORN MINE TAXI RANK (Destination) -GPWRDMGWTS0511(1001H51001GY00051613)FROM BEKKERSDAL MAIN TAXI RANK, LOAD, TURN RIGHT INTO KHOMO-EA-HLABA STREET, PROCEED TO R28 ROAD, TURN LEFT INTO R28, THEN TURN RIGHT INTO N12, LEADING TO POTCHEFSTROOM, THEN TURN LEFT INTO A PRIVATE ROAD, DROP OFF AND LOAD, PROCEED PASS GLENHARVIE, THEN TURN RIGHT INTO A PRIVATE ROAD LEADING TO LEEUDORN MINE TAXI RANK DROP OFF AND LOAD AND RETURN THE SAME ROUTE.
- 7.1.1.3 WESTONARIA MAIN TAXI RANK (DAVIES STREET) (Origin), LIBANON MINE TAXI RANK (Destination) -GPWRDMGWTS0514(1000VO1001GZ00051614)FROM WESTONARIA DAVIES STREET TAXI RANK, LOAD, TURN LEFT INTO PRESIDENT STYN STREET, TURN RIGHT INTO BOTHA STREET WHICH JOINS BRIDGES STREET, THEN PROCEED STRAIGHT TO LIBANON MINE TAXI RANK. DROP OFF AND LOAD. AND RETURN THE SAME ROUTE
- 7.1.1.3 WESTONARIA MAIN TAXI RANK (DAVIES STREET) (Origin), CARLETONVILLE MAIN TAXI RANK (Destination) -GPWRDMGWTS0528(1000VO10000M10051617)FROM DAVIES STREET TAXI RANK, LOAD, PROCEED INTO ALLEN STREET, TURN RIGHT INTO BOTHA STREET, TURN LEFT INTO LIBANON GOLD MINE PRIVATE ROAD, THEN TURN RIGHT INTO N12 (JOHANNESBURG-POTCHEFSTROOM ROAD), THEN TURN RIGHT INTO R501, PROCEED PASS COROBRICK, DROP OFF, PROCEED TO EAST-DRIEFONTEIN ROAD, DROP OFF, PROCEED TO WEST-DRIEFONTEIN ROAD, DROP OFF, PROCEED TO FOUR WAY STOP, TURN INTO AGNEW STREET, PROCEED OVER RAILWAY LINE INTO AGATE STREET, PROCEED PASS ANNAN ROAD, THEN TURN INTO ONYX AVENUE, THEN TURN LEFT INTO CARLETONVILLE TAXI RANK, DROP OFF AND LOAD. AND BACK SAME ROUTE.
- 7.1.1.3 BEKKERSDAL MAIN TAXI RANK KHOMO-EA-HLABA (Origin), POORTJIE MAIN TAXI RANK (Destination) -GWRDMGWTS0539(1001H51001H000050377)FROM BEKKERSDAL KHOMO-EA-HLABA TAXI RANK, LOAD, TURN LEFT INTO KHOMO-EA-HLABA STREET, PROCEED AND TURN LEFT INTO R28, PROCEED PASS FOURWAY STOP (JHB-POTCH), PROCEED ON R28 AND ENTER POORTJIE MAIN TAXI RANK, DROP OFF AND LOAD AND BACK USING SAME ROUTE TO BEKKERSDAL VIA WESTONARIA
- 7.1.1.3 BEKKERSDAL MAIN TAXI RANK KHOMO-EA-HLABA (Origin), KLOOF MINE TAXI RANK (Destination) -GPWRDMGWTS0519(1001H51001GX00050378)FROM BEKKERSDAL MAIN RANK INTO KHOMO-EA-HLABA STREET, LOAD, TURN LEFT INTO R28, PROCEED PAST SIMUNYE SETTLEMENT INTO FOURWAY STOP, THEN TURN RIGHT INTO N12, PROCEED TILL PROTEA, DROP OFF AND LOAD ALONG THE ROAD, PROCEED TILL LIBANON PRIVATE ROAD, DROP OFF AND PICK UP ALONG THE ROAD, PROCEED AND TURN LEFT INTO GLENHARVIE PRIVATE ROAD, PROCEED AND TURN LEFT INTO BARNSKLOOF DRIVE, DROP OFF AND PICK UP NEXT TO TOTAL GARAGE, PROCEED AND DROP OFF ALONG THE ROAD TILL STOP SIGN, THEN TURN LEFT INTO WATERSKLOOF STREET, PROCEED PASSING FOUR-WAY STOP, TURN RIGHT INTO BLOMSKLOOF STREET, DROP OFF AND PICK UP AT SPAR, PROCEED AND TURN RIGHT INTO DEVILLIERS KLOOF STREET, DROP OFF AND PICK UP TILL T-JUNCTION, TURN LEFT INTO PROTEA STREET, PROCEED AND DROP OFF/PICK UP TILL PINE STREET AND RETURN THE SAME ROUTE, TURN LEFT INTO GLENHARVIE/KLOOF PRIVATE ROAD,

PROCEED PASS KLOOF MINE OFFICES, DROP OFF AND PICK UP ALONG THE ROAD, PROCEED TO THREE WAY STOP AND TURN LEFT INTO KLOOF MINE TAXI RANK, DROP OFF AND LOAD AND BACK THE SAME ROUTE.

1) AOGPGP0110171 2) S M GAREGAE 5409290683083	3) 2433, MOSIDI STREET, BEKKERSDAL, 1779
2	GREATER WESTONARIA TRANSPORT SERVICES
4) not available New OL	5) 1 x 13 (Seating)
6)	Gazette Number: WR30 (18 Apr 2012)
7.1.) Proposed List of Routes	

7.1.1.) Minibus taxi-type service

7.1.1.1. BEKKERSDAL MAIN TAXI RANK KHOMO-EA-HLABA (Origin), LIBANON MINE TAXI RANK (Destination) -GPWRDMGWTS0513(1001H51001GZ00050376)FROM BEKEKRSDAL MAIN RANK, LOAD, TURN LEFT INTO KHOMO-EA-HLABA STREET, PROCEED TO R28 ROAD,TURN LEFT INTO R28, TURN RIGHT INTO VANDERBIJL STREET, TURN LEFT AND PROCEED OVER THE RAIL-WAY CROSSING,THEN TURN RIGHT AND LEFT THEN PROCEED STRAIGHT AND TURN RIGHT INTO BRIDGES STREET, PROCEED STRAIGHT TO LIBANON MINE TAXI RANK, DROP OFF AND LOAD

RETURN USING SAME ROUTE BACK TO BEKKERSDAL

- 7.1.1.2. WESTONARIA MAIN TAXI RANK (DAVIES STREET) (Origin), CARLETONVILLE MAIN TAXI RANK (Destination) -GPWRDMGWTS0528(1000VO10000M10051617)FROM DAVIES STREET TAXI RANK, LOAD, PROCEED INTO ALLEN STREET, TURN RIGHT INTO BOTHA STREET, TURN LEFT INTO LIBANON GOLD MINE PRIVATE ROAD, THEN TURN RIGHT INTO N12 (JOHANNESBURG-POTCHEFSTROOM ROAD), THEN TURN RIGHT INTO R501, PROCEED PASS COROBRICK, DROP OFF, PROCEED TO EAST-DRIEFONTEIN ROAD, DROP OFF, PROCEED TO WEST-DRIEFONTEIN ROAD, DROP OFF, PROCEED TO FOUR WAY STOP, TURN INTO AGNEW STREET, PROCEED OVER RAILWAY LINE INTO AGATE STREET,PROCEED PASS ANNAN ROAD, THEN TURN INTO ONYX AVENUE, THEN TURN LEFT INTO CARLETONVILLE TAXI RANK, DROP OFF AND LOAD. AND BACK SAME ROUTE.
- 7.1.1.3. WESTONARIA MAIN TAXI RANK (DAVIES STREET) (Origin), LIBANON MINE TAXI RANK (Destination) -GPWRDMGWTS0514(1000VO1001GZ00051614)FROM WESTONARIA DAVIES STREET TAXI RANK, LOAD, TURN LEFT INTO PRESIDENT STYN STREET, TURN RIGHT INTO BOTHA STREET WHICH JOINS BRIDGES STREET, THEN PROCEED STRAIGHT TO LIBANON MINE TAXI RANK. DROP OFF AND LOAD. AND RETURN THE SAME ROUTE
- 7.1.1.4. BEKKERSDAL MAIN TAXI RANK KHOMO-EA-HLABA (Origin), POORTJIE MAIN TAXI RANK (Destination) -GWRDMGWTS0539(1001H51001H000050377)FROM BEKKERSDAL KHOMO-EA-HLABA TAXI RANK, LOAD, TURN LEFT INTO KHOMO-EA-HLABA STREET, PROCEED AND TURN LEFT INTO R28, PROCEED PASS FOURWAY STOP (JHB-POTCH), PROCEED ON R28 AND ENTER POORTJIE MAIN TAXI RANK, DROP OFF AND LOAD AND BACK USING SAME ROUTE TO BEKKERSDAL VIA WESTONARIA
- 7.1.1.5. BEKKERSDAL MAIN TAXI RANK KHOMO-EA-HLABA (Origin), KLOOF MINE TAXI RANK (Destination) -GPWRDMGWTS0519(1001H51001GX00050378)FROM BEKKERSDAL MAIN RANK INTO KHOMO-EA-HLABA STREET, LOAD, TURN LEFT INTO R28, PROCEED PAST SIMUNYE SETTLEMENT INTO FOURWAY STOP, THEN TURN RIGHT INTO N12, PROCEED TILL PROTEA, DROP OFF AND LOAD ALONG THE ROAD, PROCEED TILL LIBANON PRIVATE ROAD, DROP OFF AND PICK UP ALONG THE ROAD, PROCEED AND TURN LEFT INTO GLENHARVIE PRIVATE ROAD, PROCEED AND TURN LEFT INTO BARNSKLOOF DRIVE, DROP OFF AND PICK UP NEXT TO TOTAL GARAGE, PROCEED AND DROP OFF ALONG THE ROAD TILL STOP SIGN, THEN TURN LEFT INTO WATERSKLOOF STREET, PROCEED PASSING FOUR-WAY STOP, TURN RIGHT INTO BLOMSKLOOF STREET, DROP OFF AND PICK UP AT SPAR, PROCEED AND TURN RIGHT INTO BLOMSKLOOF STREET, DROP OFF AND PICK UP AT SPAR, PROCEED AND TURN RIGHT INTO DEVILLIERS KLOOF STREET, DROP OFF AND PICK UP TILL T-JUNCTION, TURN LEFT INTO PROTEA STREET, PROCEED AND DROP OFF/PICK UP TILL PINE STREET AND RETURN THE SAME ROUTE, TURN LEFT INTO GLENHARVIE/KLOOF PRIVATE ROAD, PROCEED PASS KLOOF MINE OFFICES, DROP OFF AND PICK UP ALONG THE ROAD, PROCEED TO THREE WAY STOP AND TURN LEFT INTO KLOOF MINE TAXI RANK, DROP OFF AND LOAD AND BACK THE SAME ROUTE.
- 7.1.1.6. BEKKERSDAL MAIN TAXI RANK KHOMO-EA-HLABA (Origin), ELISBURG MINE TAXI RANK (Destination) -GPWRDMGWTS0518(1000141001GW00050379)FROM BEKKERSDAL MAIN RANK INTO KHOMO-EA-HLABA STREET, LOAD; PROCEED TO R28 ROAD, TURN LEFT INTO R28, THEN PROCEED STRAIGHT AND CROSS THE FOUR WAY STOP, DROP OFF AND PICK UP, THEN TURN RIGHT INTO A ROAD WHICH PASSES HILLSHAVEN, THEN TURN LEFT INTO A ROAD LEADING TOWARD THE MINE AND TURN LEFT INTO A PRIVATE MINE ROAD LEADING TO ELISBURG MINE RANK

AND RETURN THE SAME ROUTE

- 7.1.1.7. BEKKERSDAL MAIN TAXI RANK KHOMO-EA-HLABA (Origin), LEEUDOORN MINE TAXI RANK (Destination) -GPWRDMGWTS0511(1001H51001GY00051613)FROM BEKKERSDAL MAIN TAXI RANK, LOAD, TURN RIGHT INTO KHOMO-EA-HLABA STREET, PROCEED TO R28 ROAD, TURN LEFT INTO R28, THEN TURN RIGHT INTO N12, LEADING TO POTCHEFSTROOM, THEN TURN LEFT INTO A PRIVATE ROAD, DROP OFF AND LOAD, PROCEED PASS GLENHARVIE, THEN TURN RIGHT INTO A PRIVATE ROAD LEADING TO LEEUDORN MINE TAXI RANK DROP OFF AND LOAD AND RETURN THE SAME ROUTE.
- 7.1.1.8. WESTONARIA MAIN TAXI RANK (DAVIES STREET) (Origin), RANDFONTEIN STATION MAIN TAXI RANK (Destination) - GPWRDMGWTS0526(1001GT1001G110050407)FROM FORBES STREET TAXI RANK, LOAD, PROCEED INTO FORBES STREET, PROCEED INTO BOTHA STREET, PROCEED UP TO EDWARDS STREET, TURN RIGHT INTO R28, PROCEED TO PEZVALLEY ROAD, DROP OFF, PROCEED TO SEGAETSHO ROAD DROP OFF, PROCEED TO NGQONYELA STREET, DROP OFF, PROCEED TO FOUR-WAY STOP, DROP OFF, PROCEED TO MAIN REEF ROAD IN RANDFONTEIN, TURN LEFT INTO TWEEDE STREET, TURN RIGHT INTO VILLAGE STREET, DROP OFF, PROCEED TO SUTHERLAND STREET, TURN LEFT INTO RANDFONTEIN STATION TAXI RANK, DROP OFF AND LOAD AND RETURN THE SAME ROUTE.
- 7.1.1.9. WESTONARIA MAIN TAXI RANK (DAVIES STREET) (Origin), LENASIA & BARA STATION MAIN TAXI RANK (TRADE ROUTE MALL) (Destination) GPWRDMGWTS0522(1000VO1001H300050403)FROM WESTONARIA DAVIES STREET RANK, LOAD, PROCEED INTO PRESIDENT STREET, PROCEED INTO VAN RIEBEECK STREET, PROCEED INTO NEPUTUNUS STREET, TURN RIGHT INTO R28, THEN LEFT INTO N12, PROCEED TO ZUURBEKOM GARAGE, DROP OFF AND LOAD, PROCEED INTO R558, LEADING TO LENASIA, PROCEED OVER THE RAILWAY CROSSING, PROCEED TO TRADE ROUTE MALL MAIN RANK, DROP OFF BACK, RETURN BACK TO N12 LEADING TO JOHANNESBURG, THEN TURN LEFT INTO OLD POTCHEFSTROOM ROAD, PROCEED TO PROTEA GARDEN MALL, DROP OFF, PROCEED TO MOROKA POLICE STATION, DROP OFF ALONG THE ROAD, PROCEED TO PIMVILLE, DROP OFF ALONG THE ROAD , PROCEED TO BARAGWANATH TAXI RANK, DROP OFF AND LOAD.

AND RETURN THE SAME ROUTE

- 7.1.1.1 WESTONARIA MAIN TAXI RANK (DAVIES STREET) (Origin), KLOOF MINE TAXI RANK (Destination) -GPWRDMGWTS0510(1000VO1001GX00050404)FROM WESTONARIA DAVIES STREET TAXI RANK, LOAD, TURN LEFT INTO PRESIDENT STYN STREET, TURN RIGHT INTO VAN RIEBEECK STREET, TURN RIGHT INTO JAN BLIGNAUT STREET, THEN TURN RIGHT INTO N12 LEADING TO POTCHEFSTROOM, THEN TURN LEFT INTO A PRIVATE ROAD, DROP OFF AND PICK UP, TURN LEFT INTO BURNSKLOOF DRIVE, DROP OFF NEXT TO TOTAL GARAGE, PROCEED AND TURN LEFT INTO WATERKLOOF STREET, PROCEED PASS FOURWAY STOP, TURN RIGHT INTO BLOMSKLOOF DRIVE, PROCEED AND DROP OFF, AND PICK UP AT SPAR, PROCEED AND TURN RIGHT INTO DE VILLIERSKLOOF STREET, DROP OFF, PROCEED AND TURN LEFT INTO PROTEA AVENUE, DROP OFF, TURN BACK AT PINE STREET AND RETURN ALONG PROTEA AVENUE, TURN LEFT INTO GLENHARVIE ROAD, PROCEED PASS KLOOF MINE MAIN OFFICES, PROCEED AND TURN LEFT NEXT TO THE KLOOF OLD POST OFFICES, PROCEED AND TURN RIGHT INTO THE MINE MAIN GATE, PROCEED INTO THE MINE TAXI RANK, DROP OFF AND LOAD.RETURN THE SAME ROUTE
- 7.1.1.1 WESTONARIA MAIN TAXI RANK (EDWARD STREET) (Origin), COOKE 3 MINE TAXI RANK (Destination) -GPWRDMGWTS0527(1001GU1001HB10050405)FROM WESTONARIA EDWARD STREET MAIN TAXI RANK, LOAD, TURN RIGHT FORBES STREET, PROCEED AND TURN LEFT INTO VAN REEBIEK STREET, TURN LEFT INTO NEPTUNUS STREET, TURN RIGHT INTO R28, TURN LEFT INTO N12, PROCEED PASS SIMUNYE EXT 4, TURN LEFT INTO COOK SECTION PRIVATE RD, PROCEED ACROSS RAILWAY LINE, PROCEED AND ENTER COOK 3 MINE TAXI RANK, DROP OFF AND LOAD. RETURN THE SAME ROUTE
- 7.1.1.1 WESTONARIA MAIN TAXI RANK (DAVIES STREET) (Origin), VENTERSPOST AND TOWNSHIP PICK UP POINT NEXT TO POST OFFICE (Destination) - GPWRDMGWTS0520(1001GU1001H100050406)FROM WESTONARIA FORBES RANK, LOAD, TURN LEFT INTO FORBES STREET, THEN LEFT INTO CONDRINGTON STREET, THEN RIGHT OVER THE RAILWAY CROSSING, PROCEED AND TURN LEFT INTO VANDERBIJL STREET, PROCEED STRAIGHT TO VENTERPOST MINE, DROP OFF AND LOAD, THEN PROCEED TO VENTERPOST TOWNSHIP, DROP OFF AND LOAD. AND RETURN THE SAME ROUTE.
- 7.1.1.1 WESTONARIA MAIN TAXI RANK (DAVIES STREET) (Origin), ELISBURG MINE TAXI RANK (Destination) -GPWRDMGWTS0509(1000VO1001GW00050402)FROM WESTONARIA DAVIES STREET RANK, LOAD, PROCEED INTO PRESIDENT STREET, PROCEED INTO VAN RIEBEECK STREET, PROCEED INTO NEPTUNUS STREET, THEN TURN RIGHT INTO R28, PROCEED PASS FOUR WAY STOP, DROP OFF AND PICK UP ALONG R28, PROCEED INTO R28 ROAD LEADING TO VEREENIGING, THEN TURN RIGHT INTO A PRIVATE ROAD PASSING HILLSHAVEN, DROP OFF AND PICK UP, THEN PROCEED INTO D1520 ROAD, TURN LEFT INTO A PRIVATE ROAD

LEADING TO ELISBURG MINE TAXI RANK. DROP OFF AND LOAD AND RETURN THE SAME ROUTE.

- 7.1.1.1 WESTONARIA MAIN TAXI RANK (DAVIES STREET) (Origin), POORTJIE MAIN TAXI RANK (Destination) -GPWRDMGWTS0515(1000VO1001H000050400)FROM WESTONARIA DAVIES STREET RANK, LOAD, PROCEED INTO PRESIDENT STREET, PROCEED INTO NEPTUNUS STREET, THEN TURN RIGHT INTO R28, PROCEED PASS FOUR WAY STOP, ALONG R28 DROP OFF, PROCEED TO ENGEN GARAGE DROP OFF AND PICK UP, PROCEED TO JACHFONTEIN, DROP OFF AND PICK UP, PROCEED AND TURN LEFT INTO A ROAD LEADING TO POORTJIE MAIN RANK, DROP OFF AND LOAD AND RETURN THE SAME ROUTE
- 7.1.1.1 BEKKERSDAL MAIN TAXI RANK KHOMO-EA-HLABA (Origin), WESTERN AREAS MINE MAIN TAXI RANK (Destination) - GPWRDMGWTS0538(1000VO1001GV00050401)FROM BEKKERSDAL MAIN TAXI RANK, LOAD, TURN LEFT INTO KHOMO-EA-HLABA STREET, TURN LEFT INTO R28, PROCEED PAST SIMUNYE SETTLEMENT, TURN LEFT INTO N12, THEN TURN RIGHT INTO PRIVATE ROAD LEADING TO WESTERN AREAS MINE TAXI RANK, DROP OFF AND LOAD. AND RETURN THE SAME ROUTE
- 7.1.1.1 WESTONARIA MAIN TAXI RANK (DAVIES STREET) (Origin), LEEUDOORN MINE TAXI RANK (Destination) -GPWRDMGWTS0512(1000VO1001GY00050399)FROM WESTONARIA DAVIES STREET MAIN RANK, LOAD, TURN LEFT INTO PRESIDENT STEIN STREET, PROCEED AND TURN RIGHT INTO VAN BIEBEEK STREET, TURN RIGHT INTO JAN BLIGNAUT ROAD, PROCEED AND JOIN N12 LEADING TO POTCEFSTROOM, THEN TURN LEFT INTO A PRIVATE ROAD, DROP OFF AND LOAD, PROCEED PASS GLENHARVIE, THEN TURN RIGHT INTO A PRIVATE ROAD LEADING TO LEEUDORN MINE TAXI RANK, DROP OFF AND LOAD AND RETURN THE SAME ROUTE
- 7.1.1.1 WESTONARIA MAIN TAXI RANK (FORGES STREET) (Origin), RANDFONTEIN STATION MAIN TAXI RANK (Destination) - GPWRDMGWTS0501(1001GT1001G110050397)FROM WESTONARIA FORBES STREET MAIN TAXI RANK, LOAD, PROCEED INTO FORBES STREET, PROCEED INTO BOTHA STREET, PROCEED TO EDWARD STREET, PROCEED INTO R28, DROP-OFF AND LOAD NEXT TO SEGAETSHO ROAD, PROCEED TO NGQONYELA STREET, DROP -OFF AND PICK UP, PROCEED TO FOUR WAYS STOP, DROP OFF, PROCEED TO RANDFONTEIN MAIN REEF ROAD AND THEN TURN LEFT INTO TWEEDE STREET, TURN RIGHT INTO VILLAGE STREET, DROP OFF, PROCEED TO SUTHERLAND STREET, TURN RIGHT INTO RANDFONTEIN STATION MAIN TAXI RANK, DROP OFF AND LOAD. RETURN THE SAME ROUTE
- 7.1.1.1 BEKKERSDAL MAIN TAXI RANK KHOMO-EA-HLABA (Origin), RANDFONTEIN STATION MAIN TAXI RANK (Destination) - GPWRDMGWTS0525(1000141001G110050398)FROM KHOMO-EA-HLABA STREET, LOAD, TURN RIGHT INTO R28 TO RANDFONTEIN, PROCEED TO PELZVALLEY ROAD, DROP OFF AND PICK UP ALONG THE ROAD, PROCEED TO SEGAETSHO ROAD, DROP OFF AND PICK UP, PROCEED TO NGQONYELA STREET, DROP OFF AND PICK UP, PROCEED TO FOUR WAY STOP, DROP OFF, PROCEED TO RANDFONTEIN MAIN REEF ROAD, TURN LEFT INTO TWEEDE STREET, AND TURN RIGHT INTO VILLAGE STREET, DROP OFF, PROCEED TO SUTHERLAND STREET, TURN LEFT AND ENTER RANDFONTEIN STATION MAIN TAXI RANK, DROP OFF AND LOAD AND RETURN SAME ROUTE.
- 7.1.1.1 BEKKERSDAL MAIN TAXI RANK KHOMO-EA-HLABA (Origin), CARLETONVILLE MAIN TAXI RANK (Destination) -GPWRDMGWTS0529(10001410000M10050393)FROM BEKKERSDAL TAXI RANK ON KHOMO-EA-HLABA STREET, LOAD, TURN LEFT INTO R28, PROCEED PAST SIMUNYE SETTLEMENT UNTIL FOURWAY STOP (JOHANNESBURG-POTCHEFSTROOM). TURN RIGHT INTO N12 WEST, PROCEED AND TURN RIGHT INTO R501, PROCEED TO COROBRICK, DROP OFF, PROCEED TO EAST-DRIEFONTEIN ROAD, DROP OFF, PROCEED TO WEST-DRIEFONTEIN ROAD, DROP OFF, PROCEED TO FOURWAY STOP, TURN RIGHT INTO AGNEW ROAD, PROCEED OVER RAILWAY LINE INTO AGATE STREET, PROCEED PASS ANNAN ROAD, THEN TURN INTO ONXY AVENUE, AND THEN TURN LEFT INTO CARLETONVILLE TAXI RANK, DROP OFF AND LOAD AND BACK THE SAME ROUTE
- 7.1.1.2 BEKKERSDAL MAIN TAXI RANK KHOMO-EA-HLABA (Origin), JOHANNESBURG WANDERES MAIN RANK (Destination) - GPWRDMGWTS0524(1000141001H600050394)FROM BEKKERSDAL TAXI RANK, LOAD, PROCEED INTO KHOMO-EA-HLABA STREET, PROCEED PASS BEKKERSDAL WEST CLINIC UNTIL STOP SIGN, TURN RIGHT INTO R28. AT THE FOUR-WAY STOP, TURN LEFT INTO N12, PROCEED PASS ZUURBEKOM GARAGE, DROP OFF AND PICK UP, PROCEED TO LENZ N12 ROBOT, DROP OFF ALONG THE ROAD, PROCEED PASS THE SOWETO TURN-OFF, PROCEED ON N12, TURN LEFT INTO M2 EAST AND THEN TURN INTO RISSIK STREET. TURN RIGHT INTO BREE STREET AND THEN TURN LEFT INTO WANDERERS STREET, PROCEED AND ENTER WANDERES TAXI RANK. DROP OFF AND LOAD AND BACK THE SAME ROUTE.
- 7.1.1.2 BEKKERSDAL MAIN TAXI RANK KHOMO-EA-HLABA (Origin), MACHAENENG TAXI RANK (Destination) -GPWRDMGWTS0547(1000141001H800050395)FROM BEKKERSDAL TAXI RANK, LOAD, TURN LEFT INTO

KHOMO-EA-HLABA STREET, PROCEED AND TURN LEFT INTO R28 TO VEREENIGING, PROCEED AND PASS THE JHB-POTCH FOUR-WAY STOP. PROCEED ON R28 AND TURN LEFT INTO GOLDEN HIGHWAY, AND TURN RIGHT INTO EVATON. COLLECT HAWKERS FROM THE FOLLOWING ADDRESS – 293 AVENDAL RD, 276 BATES ROAD, 293 WEST ROAD, 380 AVONDAL ROAD, 277 AVONDAL RD BACK THE SAME ROUTE

7.1.1.2 BEKKERSDAL MAIN TAXI RANK KHOMO-EA-HLABA (Origin), WESTONARIA MAIN TAXI RANK (EDWARD STREET) (Destination) - GPWRDMGWTS0505(1000141001GU00050392)FROM BEKKERSDAL MAIN TAXI RANK, LOAD, TURN RIGHT INTO KHOMO-EA-HLABA STREET, PROCEED AND TURN LEFT INTO R28, PROCEED AND TURN RIGHT INTO VAN DER BEIJL STREET. DROP OFF AND PICK UP, PROCEED TO GRINAKER, DROP OFF AND PICK UP, THEN TURN LEFT TO RAILWAY CROSSING, THEN TURN RIGHT INTO INDUSTRIAL AREA INTO DARFCALL STREET, PROCEED AND TURN LEFT INTO EDWARD AVENUE, PROCEED AND TURN RIGHT INTO THE WESTONARIA EDWARD STREET TAXI RANK. DROP OFF AND LOAD.

RETURN THE SAM EROUTE

ALTERNATIVELY: FROM R28, DROP OFF AT REAKAGA ROAD, PROCEED AND TURN BACK INTO EDWARD STREET, PROCEED ON EDWARD AND DROP OFF ALONG THE ROAD, PROCEED UNTIL YOU EBTER THE WESTONARION EDWARD STREET TAXI RANK

RETURN: TURN RIGHT INTO FORBES STREET, TURN LEFT INTO BOTHA STREET, TURN RIGHT INTO EDWARD STREET, AND PROCEED THROUGH THE SAME ROUTE TO BEKKERSDAL MAIN TAXI RANK.

- 7.1.1.2 BEKKERSDAL MAIN TAXI RANK KHOMO-EA-HLABA (Origin), WESTERN AREAS MINE MAIN TAXI RANK (Destination) - GPWRDMGWTS0517(1000141001GV00050391)FROM BEKKERSDAL MAIN RANK KHOMO-EA-HLABA STREET, LOAD,TURN LEFT INTO R28 PROCEED, PROCEED PAST SIMUNYE SETTLEMENT, PROCEED TO FOUR WAY STOP, DROP OFF AND LOAD THEN TURN LEFT INTO N12, THEN TURN RIGHT INTO A PRIVATE ROAD LEADING STRAIGHT TO WESTERN AREAS MINE TAXI RANK, DROP OFF AND LOAD AND RETURN THE SAME ROUTE
- 7.1.1.2 BEKKERSDAL MAIN TAXI RANK KHOMO-EA-HLABA (Origin), LENASIA & BARA MAIN TAXI RANK (STATRADE ROUTE MALL) (Destination) - GPWRDMGWTS0521(1000141001H200050390)FROM BEKKERSDAL MAIN RANK, RIGHT INTO KHOMO-EA-HLABA STREET, LOAD, THEN TURN LEFT INTO R28, THEN TURN LEFT INTO N12 LEADING TO JOHANNESBURG, THEN TURN RIGHT INTO R558 LEADING TO LENASIA, THEN TURN LEFT AND PROCEED OVER THE RAILWAY CROSSING, PROCEED TO MAIN RANK TRADE ROUTE MALL, DROP OFF, THEN BACK TO N12 LEADING TO JOHANNESBURG, THEN TURN LEFT INTO OLD POTCHEFSTROOM ROAD, STRAIGHT, PASS PROTEA GARDENS MALL, DROP OFF, PROCEED TO MOROKA POLICE STATION, DROP OFF ALONG THE ROAD, PROCEED TO PIMVILLE, DROP OFF, PROCEED TO BARAGWANATH TAXI RANK, DROP OFF AND LOAD AND RETURN THE SAME ROUTE.
- 7.1.1.2 BEKKERSDAL MAIN TAXI RANK KHOMO-EA-HLABA (Origin), LERATON HOSPITAL TAXI RANK (Destination) -GPWRDMGWTS0531(1000141001H910050388)FROM BEKKERSDAL MAIN RANK, LOAD, TURN LEFT INTO KHOMO-EA-HLABA STREET, TURN LEFT INTO PANYA-PANYA STREET, PROCEED TO THE NORTH WEST EXIT, TURN RIGHT INTO THE ROAD BETWEEN R28 & R558, THEN STRAIGHT AND TURN LEFT INTO R559. THEN STRAIGHT AND PASS A FOURWAY STOP, AND LEFT INTO LERATONG HOSPITAL MAIN TAXI RANK, DROP OFF AND LOAD. AND RETURN SAME ROUTE
- 7.1.1.2 BEKKERSDAL MAIN TAXI RANK KHOMO-EA-HLABA (Origin), COOKE 1, 2,3 & DOORNKOP MINE TAXI RANK (Destination) - GPWRDMGWTS0530(1000141001HA10050389)FROM BEKKERSDAL MAIN RANK, LOAD, TURN LEFT INTO KHOMO-EA-HLABA STREET, TURN LEFT INTO PANYA-PANYA STREET, THEN PROCEED TOWARDS THE NORTH-WEST, EXIT INTO THE ROAD BETWEEN R28 & R559, THEN TURN RIGHT INTO COOKE 2 MINE RANK, DROP OFF AND LOAD, PROCEED TO COOKE 3 MINE RANK, DROP OFF AND LOAD,PROCEED TO COOKE 1 MINE RANK, DROP OFF AND LOAD, RETURN BACK TO R559, PROCEED AND TURN LEFT INTO R558, PROCEED AND RETURN THE SAME ROUTE TO BEKKERSDAL
- 7.1.1.2 BEKKERSDAL MAIN TAXI RANK KHOMO-EA-HLABA (Origin), ELISBURG MINE TAXI RANK (Destination) -GPWRDMGWTS0537(1000141001GW00050386)FROM BEKKERSDAL MAIN RANK, LOAD, TURN LEFT INTO KHOMO-EA-HLABA STREET, PROCEED AND TURN LEFT INTO R28,TURN RIGHT INTO N12, PROCEED STRAIGHT UNTIL TURNING RIGHT INTO ROAD PASSING HILLSHAVEN, TURN LEFT INTO ROAD LEADING TO ELISBURG MINE TAXI RANK, DROP OFF AND LOAD AND RETURN BACK TO BEKKERSDAL PASS WESTONARIA
- 7.1.1.2 BEKKERSDAL MAIN TAXI RANK KHOMO-EA-HLABA (Origin), VENTERSPOST AND TOWNSHIP PICK UP POINT NEXT TO POST OFFICE (Destination) - GPWRDMGWTS0532(1000141001H100050387)FROM BEKKERSDAL MAIN RANK, LOAD, TURN LEFT INTO KHOMO-EA-HLABA STREET, PROCEED STRAIGHT AND PASS THE R28, TURN 18

RIGHT INTO A ROAD LEADING TO VENTERSPOST, PROCEED AND DROP OFF AT STOP SIGN, TURN RIGHT INTO VENTERSPOST PRIVATE ROAD, PROCEED AND ENTER VENTERSPOST TOWNSHIP TEMPORARY TAXI RANK NEXT TO POST OFFICE, DROP OFF AND LOAD. RETURN BACK THE SAME ROUTE

- 7.1.1.2 BEKKERSDAL MAIN TAXI RANK KHOMO-EA-HLABA (Origin), CARLETONVILLE MAIN TAXI RANK (Destination) -GPWRDMGWTS0535(10001410000M10050385)FROM BEKKERSDAL MAIN RANK, LOAD, TURN LEFT INTO KHOMO-EA-HLABA STREET, PROCEED AND TURN LEFT INTO R28, PROCEED TILL FOUR-WAY STOP (JHB-POTCH), TURN RIGHT INTO N12 WEST, PROCEED AND TURN RIGHT INTO R501, PROCEED UNTIL FOUR-WAY STOP, TURN RIGHT INTO ADNEW STREET, PROCEED OVER RAILWAY LINE INTO AGATE STREET, PROCEED ACROSS ANNAN ROAD, PROCEED INTO ONXY AVENUE, THEN TURN LEFT INTO CARLETONVILLE TAXI RANK, DROP OFF AND LOAD AND BACK THE SAME ROUTE
- 7.1.1.3 BEKKERSDAL MAIN TAXI RANK KHOMO-EA-HLABA (Origin), LEEUDOORN MINE TAXI RANK (Destination) -GPWRDMGWTS0533(1000141001GY00050382)FROM BEKKERSDAL MAIN RANK, LOAD, TURN LEFT INTO KHOMO-EA-HLABA STREET, PROCEED AND TURN LEFT INTO R28, THEN TURN RIGHT INTO N12, TURN LEFT INTO PRIVATE ROAD PASSING GLENHARVIE, THEN TURN RIGHT INTO LEEUDORN MINE TAXI RANK, DROP OFF AND LOAD. AND RETURN SAME ROUTE
- 7.1.1.3 BEKKERSDAL MAIN TAXI RANK KHOMO-EA-HLABA (Origin), LIBANON MINE TAXI RANK (Destination) -GPWRDMGWTS0534(1000141001GZ00050383)FROM BEKEKRSDAL MAIN RANK, LOAD, TURN LEFT INTO KHOMO-EA-HLABA STREET, PROCEED AND TURN LEFT INTO R28, TURN RIGHT INTO VANDERBIJL STREET, TURN LEFT AND PROCEED OVER RAILWAY LINE, TURN RIGHT INTO BRIDGES STREET, THEN PROCEED STRAIGHT TO LIBANON MINE TAXI RANK, DROP OFF AND LOAD RETURN USING SAME ROUTE BACK TO BEKKERSDAL
- 7.1.1.3 BEKKERSDAL MAIN TAXI RANK KHOMO-EA-HLABA (Origin), KLOOF MINE TAXI RANK (Destination) -GWRDMGWTS0536(1000141001GX00050384)FROM BEKKERSDAL MAIN RANK, LOAD, TURN LEFT INTO KHOMO-EA-HLABA STREET, PROCEED AND TURN LEFT INTO R28, TURN RIGHT INTO N12, THEN TURN LEFT INTO ROAD PASSING GLENHARVIE, THEN TURN LEFT INTO PRIVATE ROAD LEADING STRAIGHT TO KLOOF MINE TAXI RANK, DROP OFF AND LOAD AND RETURN BACK SAME ROUTE
- 7.1.1.3 BEKKERSDAL MAIN TAXI RANK KHOMO-EA-HLABA (Origin), POORTJIE MAIN TAXI RANK (Destination) -GPWRDMGWTS0516(1000141001H000050380)FROM BEKKERSDAL MAIN RANK KHOMO-EA-HLABA STREET, LOAD, TURN LEFT INTO R28, PROCEED PAST SIMUNYE SETTLEMENT, PROCEED PASS FOUR WAY STOP, PROCEED ALONG R28 TO ENGEN GARAGE, DROP OFF AND PICK UP, THEN PROCEED STRAIGHT ALONG A ROAD LEADING TO VEREENIGING THEN TURN LEFT INTO A ROAD LEADING TO POORTJIE TAXI RANK, DROP OFF AND LOAD AND RETURN THE SAME ROUTE.
- 7.1.1.3 WESTONARIA MAIN TAXI RANK (DAVIES STREET) (Origin), WESTERN AREAS MINE MAIN TAXI RANK (Destination) - GPWRDMGWTS0508(1000141001GV00050381)FROM WESTONARIA DAVIES STREET RANK, LOAD, PROCEED INTO PRESIDENT STREET, PROCEED INTO VAN RIEBECK STREET, PROCEED INTO NEPTUNUS STREET, THEN TURN RIGHT INTO R28, PROCEED AND TURN LEFT INTO N12, THEN TURN RIGHT INTO A PRIVATE ROAD LEADING STRAIGHT TO WESTERN AREAS MINE TAXI RANK, DROP OFF AND LOAD AND RETURN THE SAME ROUTE.

1) AOGPGP0110171 2) M.M MAJOLA 5801205575083 7	3) 2434 GODLO STREET, BEKKERSDAL, WESTONARIA, 1759 GREATER WESTONARIA TRANSPORT SERVICES
4) not available New OL6)	5) 1 x 13 (Seating) Gazette Number: WR30 (18 Apr 2012)

7.1.) Proposed List of Routes

7.1.1.) Minibus taxi-type service

7.1.1.1. BEKKERSDAL MAIN TAXI RANK KHOMO-EA-HLABA (Origin), POORTJIE MAIN TAXI RANK (Destination) -GPWRDMGWTS0516(1000141001H000050380)FROM BEKKERSDAL MAIN RANK KHOMO-EA-HLABA STREET, LOAD, TURN LEFT INTO R28, PROCEED PAST SIMUNYE SETTLEMENT, PROCEED PASS FOUR WAY STOP, PROCEED ALONG R28 TO ENGEN GARAGE, DROP OFF AND PICK UP, THEN PROCEED STRAIGHT ALONG A ROAD LEADING TO VEREENIGING THEN TURN LEFT INTO A ROAD LEADING TO POORTJIE TAXI RANK, DROP OFF AND LOAD AND RETURN THE SAME ROUTE.

- 7.1.1.2. WESTONARIA MAIN TAXI RANK (DAVIES STREET) (Origin), WESTERN AREAS MINE MAIN TAXI RANK (Destination) - GPWRDMGWTS0508(1000141001GV00050381)FROM WESTONARIA DAVIES STREET RANK, LOAD, PROCEED INTO PRESIDENT STREET, PROCEED INTO VAN RIEBECK STREET, PROCEED INTO NEPTUNUS STREET, THEN TURN RIGHT INTO R28, PROCEED AND TURN LEFT INTO N12, THEN TURN RIGHT INTO A PRIVATE ROAD LEADING STRAIGHT TO WESTERN AREAS MINE TAXI RANK, DROP OFF AND LOAD AND RETURN THE SAME ROUTE.
- 7.1.1.3. BEKKERSDAL MAIN TAXI RANK KHOMO-EA-HLABA (Origin), KLOOF MINE TAXI RANK (Destination) -GWRDMGWTS0536(1000141001GX00050384)FROM BEKKERSDAL MAIN RANK, LOAD, TURN LEFT INTO KHOMO-EA-HLABA STREET, PROCEED AND TURN LEFT INTO R28, TURN RIGHT INTO N12, THEN TURN LEFT INTO ROAD PASSING GLENHARVIE, THEN TURN LEFT INTO PRIVATE ROAD LEADING STRAIGHT TO KLOOF MINE TAXI RANK, DROP OFF AND LOAD AND RETURN BACK SAME ROUTE
- 7.1.1.4. BEKKERSDAL MAIN TAXI RANK KHOMO-EA-HLABA (Origin), CARLETONVILLE MAIN TAXI RANK (Destination) -GPWRDMGWTS0535(10001410000M10050385)FROM BEKKERSDAL MAIN RANK, LOAD, TURN LEFT INTO KHOMO-EA-HLABA STREET, PROCEED AND TURN LEFT INTO R28, PROCEED TILL FOUR-WAY STOP (JHB-POTCH), TURN RIGHT INTO N12 WEST, PROCEED AND TURN RIGHT INTO R501, PROCEED UNTIL FOUR-WAY STOP, TURN RIGHT INTO ADNEW STREET, PROCEED OVER RAILWAY LINE INTO AGATE STREET, PROCEED ACROSS ANNAN ROAD, PROCEED INTO ONXY AVENUE, THEN TURN LEFT INTO CARLETONVILLE TAXI RANK, DROP OFF AND LOAD AND BACK THE SAME ROUTE
- 7.1.1.5. BEKKERSDAL MAIN TAXI RANK KHOMO-EA-HLABA (Origin), LEEUDOORN MINE TAXI RANK (Destination) -GPWRDMGWTS0533(1000141001GY00050382)FROM BEKKERSDAL MAIN RANK, LOAD, TURN LEFT INTO KHOMO-EA-HLABA STREET, PROCEED AND TURN LEFT INTO R28, THEN TURN RIGHT INTO N12, TURN LEFT INTO PRIVATE ROAD PASSING GLENHARVIE, THEN TURN RIGHT INTO LEEUDORN MINE TAXI RANK, DROP OFF AND LOAD. AND RETURN SAME ROUTE
- 7.1.1.6. BEKKERSDAL MAIN TAXI RANK KHOMO-EA-HLABA (Origin), LIBANON MINE TAXI RANK (Destination) -GPWRDMGWTS0534(1000141001GZ00050383)FROM BEKEKRSDAL MAIN RANK, LOAD, TURN LEFT INTO KHOMO-EA-HLABA STREET, PROCEED AND TURN LEFT INTO R28, TURN RIGHT INTO VANDERBIJL STREET, TURN LEFT AND PROCEED OVER RAILWAY LINE, TURN RIGHT INTO BRIDGES STREET, THEN PROCEED STRAIGHT TO LIBANON MINE TAXI RANK, DROP OFF AND LOAD RETURN USING SAME ROUTE BACK TO BEKKERSDAL
- 7.1.1.7. BEKKERSDAL MAIN TAXI RANK KHOMO-EA-HLABA (Origin), ELISBURG MINE TAXI RANK (Destination) -GPWRDMGWTS0537(1000141001GW00050386)FROM BEKKERSDAL MAIN RANK, LOAD, TURN LEFT INTO KHOMO-EA-HLABA STREET, PROCEED AND TURN LEFT INTO R28,TURN RIGHT INTO N12, PROCEED STRAIGHT UNTIL TURNING RIGHT INTO ROAD PASSING HILLSHAVEN, TURN LEFT INTO ROAD LEADING TO ELISBURG MINE TAXI RANK, DROP OFF AND LOAD AND RETURN BACK TO BEKKERSDAL PASS WESTONARIA
- 7.1.1.8. BEKKERSDAL MAIN TAXI RANK KHOMO-EA-HLABA (Origin), VENTERSPOST AND TOWNSHIP PICK UP POINT NEXT TO POST OFFICE (Destination) - GPWRDMGWTS0532(1000141001H100050387)FROM BEKKERSDAL MAIN RANK, LOAD, TURN LEFT INTO KHOMO-EA-HLABA STREET, PROCEED STRAIGHT AND PASS THE R28, TURN RIGHT INTO A ROAD LEADING TO VENTERSPOST, PROCEED AND DROP OFF AT STOP SIGN, TURN RIGHT INTO VENTERSPOST PRIVATE ROAD, PROCEED AND ENTER VENTERSPOST TOWNSHIP TEMPORARY TAXI RANK NEXT TO POST OFFICE, DROP OFF AND LOAD. RETURN BACK THE SAME ROUTE
- 7.1.1.9. BEKKERSDAL MAIN TAXI RANK KHOMO-EA-HLABA (Origin), LERATON HOSPITAL TAXI RANK (Destination) -GPWRDMGWTS0531(1000141001H910050388)FROM BEKKERSDAL MAIN RANK, LOAD, TURN LEFT INTO KHOMO-EA-HLABA STREET, TURN LEFT INTO PANYA-PANYA STREET, PROCEED TO THE NORTH WEST EXIT, TURN RIGHT INTO THE ROAD BETWEEN R28 & R558, THEN STRAIGHT AND TURN LEFT INTO R559. THEN STRAIGHT AND PASS A FOURWAY STOP, AND LEFT INTO LERATONG HOSPITAL MAIN TAXI RANK, DROP OFF AND LOAD. AND RETURN SAME ROUTE
- 7.1.1.1 BEKKERSDAL MAIN TAXI RANK KHOMO-EA-HLABA (Origin), COOKE 1, 2,3 & DOORNKOP MINE TAXI RANK (Destination) - GPWRDMGWTS0530(1000141001HA10050389)FROM BEKKERSDAL MAIN RANK, LOAD, TURN LEFT INTO KHOMO-EA-HLABA STREET, TURN LEFT INTO PANYA-PANYA STREET, THEN PROCEED TOWARDS THE NORTH-WEST, EXIT INTO THE ROAD BETWEEN R28 & R559, THEN TURN RIGHT INTO COOKE 2 MINE RANK, 20

DROP OFF AND LOAD, PROCEED TO COOKE 3 MINE RANK, DROP OFF AND LOAD, PROCEED TO COOKE 1 MINE RANK, DROP OFF AND LOAD, RETURN BACK TO R559, PROCEED AND TURN LEFT INTO R558, PROCEED AND RETURN THE SAME ROUTE TO BEKKERSDAL

- 7.1.1.1 BEKKERSDAL MAIN TAXI RANK KHOMO-EA-HLABA (Origin), LENASIA & BARA MAIN TAXI RANK (STATRADE ROUTE MALL) (Destination) - GPWRDMGWTS0521(1000141001H200050390)FROM BEKKERSDAL MAIN RANK, RIGHT INTO KHOMO-EA-HLABA STREET, LOAD, THEN TURN LEFT INTO R28, THEN TURN LEFT INTO N12 LEADING TO JOHANNESBURG, THEN TURN RIGHT INTO R558 LEADING TO LENASIA, THEN TURN LEFT AND PROCEED OVER THE RAILWAY CROSSING, PROCEED TO MAIN RANK TRADE ROUTE MALL, DROP OFF, THEN BACK TO N12 LEADING TO JOHANNESBURG, THEN TURN LEFT INTO OLD POTCHEFSTROOM ROAD, STRAIGHT, PASS PROTEA GARDENS MALL, DROP OFF, PROCEED TO MOROKA POLICE STATION, DROP OFF ALONG THE ROAD, PROCEED TO PIMVILLE, DROP OFF, PROCEED TO BARAGWANATH TAXI RANK, DROP OFF AND LOAD AND RETURN THE SAME ROUTE.
- 7.1.1.1 BEKKERSDAL MAIN TAXI RANK KHOMO-EA-HLABA (Origin), WESTERN AREAS MINE MAIN TAXI RANK (Destination) - GPWRDMGWTS0517(1000141001GV00050391)FROM BEKKERSDAL MAIN RANK KHOMO-EA-HLABA STREET, LOAD,TURN LEFT INTO R28 PROCEED, PROCEED PAST SIMUNYE SETTLEMENT, PROCEED TO FOUR WAY STOP, DROP OFF AND LOAD THEN TURN LEFT INTO N12, THEN TURN RIGHT INTO A PRIVATE ROAD LEADING STRAIGHT TO WESTERN AREAS MINE TAXI RANK, DROP OFF AND LOAD AND RETURN THE SAME ROUTE
- 7.1.1.1 BEKKERSDAL MAIN TAXI RANK KHOMO-EA-HLABA (Origin), WESTONARIA MAIN TAXI RANK (EDWARD STREET) (Destination) - GPWRDMGWTS0505(1000141001GU00050392)FROM BEKKERSDAL MAIN TAXI RANK, LOAD, TURN RIGHT INTO KHOMO-EA-HLABA STREET, PROCEED AND TURN LEFT INTO R28, PROCEED AND TURN RIGHT INTO VAN DER BEIJL STREET. DROP OFF AND PICK UP, PROCEED TO GRINAKER, DROP OFF AND PICK UP, THEN TURN LEFT TO RAILWAY CROSSING, THEN TURN RIGHT INTO INDUSTRIAL AREA INTO DARFCALL STREET, PROCEED AND TURN LEFT INTO EDWARD AVENUE, PROCEED AND TURN RIGHT INTO THE WESTONARIA EDWARD STREET TAXI RANK. DROP OFF AND LOAD.

RETURN THE SAM EROUTE

ALTERNATIVELY: FROM R28, DROP OFF AT REAKAGA ROAD, PROCEED AND TURN BACK INTO EDWARD STREET, PROCEED ON EDWARD AND DROP OFF ALONG THE ROAD, PROCEED UNTIL YOU EBTER THE WESTONARION EDWARD STREET TAXI RANK

RETURN: TURN RIGHT INTO FORBES STREET, TURN LEFT INTO BOTHA STREET, TURN RIGHT INTO EDWARD STREET, AND PROCEED THROUGH THE SAME ROUTE TO BEKKERSDAL MAIN TAXI RANK.

- 7.1.1.1 BEKKERSDAL MAIN TAXI RANK KHOMO-EA-HLABA (Origin), CARLETONVILLE MAIN TAXI RANK (Destination) -GPWRDMGWTS0529(10001410000M10050393)FROM BEKKERSDAL TAXI RANK ON KHOMO-EA-HLABA STREET, LOAD, TURN LEFT INTO R28, PROCEED PAST SIMUNYE SETTLEMENT UNTIL FOURWAY STOP (JOHANNESBURG-POTCHEFSTROOM). TURN RIGHT INTO N12 WEST, PROCEED AND TURN RIGHT INTO R501, PROCEED TO COROBRICK, DROP OFF, PROCEED TO EAST-DRIEFONTEIN ROAD, DROP OFF, PROCEED TO WEST-DRIEFONTEIN ROAD, DROP OFF, PROCEED TO FOURWAY STOP, TURN RIGHT INTO AGNEW ROAD, PROCEED OVER RAILWAY LINE INTO AGATE STREET, PROCEED PASS ANNAN ROAD, THEN TURN INTO ONXY AVENUE, AND THEN TURN LEFT INTO CARLETONVILLE TAXI RANK, DROP OFF AND LOAD AND BACK THE SAME ROUTE
- 7.1.1.1 BEKKERSDAL MAIN TAXI RANK KHOMO-EA-HLABA (Origin), JOHANNESBURG WANDERES MAIN RANK (Destination) - GPWRDMGWTS0524(1000141001H600050394)FROM BEKKERSDAL TAXI RANK, LOAD, PROCEED INTO KHOMO-EA-HLABA STREET, PROCEED PASS BEKKERSDAL WEST CLINIC UNTIL STOP SIGN, TURN RIGHT INTO R28. AT THE FOUR-WAY STOP, TURN LEFT INTO N12, PROCEED PASS ZUURBEKOM GARAGE, DROP OFF AND PICK UP, PROCEED TO LENZ N12 ROBOT, DROP OFF ALONG THE ROAD, PROCEED PASS THE SOWETO TURN-OFF, PROCEED ON N12, TURN LEFT INTO M2 EAST AND THEN TURN INTO RISSIK STREET. TURN RIGHT INTO BREE STREET AND THEN TURN LEFT INTO WANDERERS STREET, PROCEED AND ENTER WANDERES TAXI RANK. DROP OFF AND LOAD AND BACK THE SAME ROUTE.
- 7.1.1.1 BEKKERSDAL MAIN TAXI RANK KHOMO-EA-HLABA (Origin), MACHAENENG TAXI RANK (Destination) -GPWRDMGWTS0547(1000141001H800050395)FROM BEKKERSDAL TAXI RANK, LOAD, TURN LEFT INTO KHOMO-EA-HLABA STREET, PROCEED AND TURN LEFT INTO R28 TO VEREENIGING, PROCEED AND PASS THE JHB-POTCH FOUR-WAY STOP. PROCEED ON R28 AND TURN LEFT INTO GOLDEN HIGHWAY, AND TURN RIGHT INTO EVATON. COLLECT HAWKERS FROM THE FOLLOWING ADDRESS – 293 AVENDAL RD, 276 BATES ROAD, 293 WEST ROAD, 380 AVONDAL ROAD, 277 AVONDAL RD BACK THE SAME ROUTE

- 7.1.1.1 WESTONARIA MAIN TAXI RANK (FORGES STREET) (Origin), RANDFONTEIN STATION MAIN TAXI RANK (Destination) - GPWRDMGWTS0501(1001GT1001G110050397)FROM WESTONARIA FORBES STREET MAIN TAXI RANK, LOAD, PROCEED INTO FORBES STREET, PROCEED INTO BOTHA STREET, PROCEED TO EDWARD STREET, PROCEED INTO R28, DROP-OFF AND LOAD NEXT TO SEGAETSHO ROAD, PROCEED TO NGQONYELA STREET, DROP -OFF AND PICK UP, PROCEED TO FOUR WAYS STOP, DROP OFF, PROCEED TO RANDFONTEIN MAIN REEF ROAD AND THEN TURN LEFT INTO TWEEDE STREET, TURN RIGHT INTO VILLAGE STREET, DROP OFF, PROCEED TO SUTHERLAND STREET, TURN RIGHT INTO RANDFONTEIN STATION MAIN TAXI RANK, DROP OFF AND LOAD. RETURN THE SAME ROUTE
- 7.1.1.1 BEKKERSDAL MAIN TAXI RANK KHOMO-EA-HLABA (Origin), RANDFONTEIN STATION MAIN TAXI RANK (Destination) - GPWRDMGWTS0525(1000141001G110050398)FROM KHOMO-EA-HLABA STREET, LOAD, TURN RIGHT INTO R28 TO RANDFONTEIN, PROCEED TO PELZVALLEY ROAD, DROP OFF AND PICK UP ALONG THE ROAD, PROCEED TO SEGAETSHO ROAD, DROP OFF AND PICK UP, PROCEED TO NGQONYELA STREET, DROP OFF AND PICK UP, PROCEED TO FOUR WAY STOP, DROP OFF, PROCEED TO RANDFONTEIN MAIN REEF ROAD, TURN LEFT INTO TWEEDE STREET, AND TURN RIGHT INTO VILLAGE STREET, DROP OFF, PROCEED TO SUTHERLAND STREET, TURN LEFT AND ENTER RANDFONTEIN STATION MAIN TAXI RANK, DROP OFF AND LOAD AND RETURN SAME ROUTE.
- 7.1.1.1 WESTONARIA MAIN TAXI RANK (DAVIES STREET) (Origin), LEEUDOORN MINE TAXI RANK (Destination) -GPWRDMGWTS0512(1000VO1001GY00050399)FROM WESTONARIA DAVIES STREET MAIN RANK, LOAD, TURN LEFT INTO PRESIDENT STEIN STREET, PROCEED AND TURN RIGHT INTO VAN BIEBEEK STREET, TURN RIGHT INTO JAN BLIGNAUT ROAD, PROCEED AND JOIN N12 LEADING TO POTCEFSTROOM, THEN TURN LEFT INTO A PRIVATE ROAD, DROP OFF AND LOAD, PROCEED PASS GLENHARVIE, THEN TURN RIGHT INTO A PRIVATE ROAD LEADING TO LEEUDORN MINE TAXI RANK, DROP OFF AND LOAD AND RETURN THE SAME ROUTE
- 7.1.1.2 WESTONARIA MAIN TAXI RANK (DAVIES STREET) (Origin), POORTJIE MAIN TAXI RANK (Destination) -GPWRDMGWTS0515(1000VO1001H000050400)FROM WESTONARIA DAVIES STREET RANK, LOAD, PROCEED INTO PRESIDENT STREET, PROCEED INTO NEPTUNUS STREET, THEN TURN RIGHT INTO R28, PROCEED PASS FOUR WAY STOP, ALONG R28 DROP OFF, PROCEED TO ENGEN GARAGE DROP OFF AND PICK UP, PROCEED TO JACHFONTEIN, DROP OFF AND PICK UP, PROCEED AND TURN LEFT INTO A ROAD LEADING TO POORTJIE MAIN RANK, DROP OFF AND LOAD AND RETURN THE SAME ROUTE
- 7.1.1.2 BEKKERSDAL MAIN TAXI RANK KHOMO-EA-HLABA (Origin), WESTERN AREAS MINE MAIN TAXI RANK (Destination) - GPWRDMGWTS0538(1000VO1001GV00050401)FROM BEKKERSDAL MAIN TAXI RANK, LOAD, TURN LEFT INTO KHOMO-EA-HLABA STREET, TURN LEFT INTO R28, PROCEED PAST SIMUNYE SETTLEMENT, TURN LEFT INTO N12, THEN TURN RIGHT INTO PRIVATE ROAD LEADING TO WESTERN AREAS MINE TAXI RANK, DROP OFF AND LOAD. AND RETURN THE SAME ROUTE
- 7.1.1.2 WESTONARIA MAIN TAXI RANK (DAVIES STREET) (Origin), ELISBURG MINE TAXI RANK (Destination) -GPWRDMGWTS0509(1000VO1001GW00050402)FROM WESTONARIA DAVIES STREET RANK, LOAD, PROCEED INTO PRESIDENT STREET, PROCEED INTO VAN RIEBEECK STREET, PROCEED INTO NEPTUNUS STREET, THEN TURN RIGHT INTO R28, PROCEED PASS FOUR WAY STOP, DROP OFF AND PICK UP ALONG R28, PROCEED INTO R28 ROAD LEADING TO VEREENIGING, THEN TURN RIGHT INTO A PRIVATE ROAD PASSING HILLSHAVEN, DROP OFF AND PICK UP, THEN PROCEED INTO D1520 ROAD, TURN LEFT INTO A PRIVATE ROAD LEADING TO ELISBURG MINE TAXI RANK. DROP OFF AND LOAD AND RETURN THE SAME ROUTE.
- 7.1.1.2 WESTONARIA MAIN TAXI RANK (EDWARD STREET) (Origin), COOKE 3 MINE TAXI RANK (Destination) -GPWRDMGWTS0527(1001GU1001HB10050405)FROM WESTONARIA EDWARD STREET MAIN TAXI RANK, LOAD, TURN RIGHT FORBES STREET, PROCEED AND TURN LEFT INTO VAN REEBIEK STREET, TURN LEFT INTO NEPTUNUS STREET, TURN RIGHT INTO R28, TURN LEFT INTO N12, PROCEED PASS SIMUNYE EXT 4, TURN LEFT INTO COOK SECTION PRIVATE RD, PROCEED ACROSS RAILWAY LINE, PROCEED AND ENTER COOK 3 MINE TAXI RANK, DROP OFF AND LOAD. RETURN THE SAME ROUTE
- 7.1.1.2 WESTONARIA MAIN TAXI RANK (DAVIES STREET) (Origin), VENTERSPOST AND TOWNSHIP PICK UP POINT NEXT TO POST OFFICE (Destination) - GPWRDMGWTS0520(1001GU1001H100050406)FROM WESTONARIA FORBES RANK, LOAD, TURN LEFT INTO FORBES STREET, THEN LEFT INTO CONDRINGTON STREET, THEN RIGHT OVER THE RAILWAY CROSSING, PROCEED AND TURN LEFT INTO VANDERBIJL STREET, PROCEED STRAIGHT TO VENTERPOST MINE, DROP OFF AND LOAD, THEN PROCEED TO VENTERPOST TOWNSHIP, DROP OFF AND LOAD. AND RETURN THE SAME ROUTE.

- 7.1.1.2 WESTONARIA MAIN TAXI RANK (DAVIES STREET) (Origin), LENASIA & BARA STATION MAIN TAXI RANK (TRADE ROUTE MALL) (Destination) GPWRDMGWTS0522(1000VO1001H300050403)FROM WESTONARIA DAVIES STREET RANK, LOAD, PROCEED INTO PRESIDENT STREET, PROCEED INTO VAN RIEBEECK STREET, PROCEED INTO NEPUTUNUS STREET, TURN RIGHT INTO R28, THEN LEFT INTO N12, PROCEED TO ZUURBEKOM GARAGE, DROP OFF AND LOAD, PROCEED INTO R558, LEADING TO LENASIA, PROCEED OVER THE RAILWAY CROSSING, PROCEED TO TRADE ROUTE MALL MAIN RANK, DROP OFF BACK, RETURN BACK TO N12 LEADING TO JOHANNESBURG, THEN TURN LEFT INTO OLD POTCHEFSTROOM ROAD, PROCEED TO PROTEA GARDEN MALL, DROP OFF, PROCEED TO MOROKA POLICE STATION, DROP OFF ALONG THE ROAD, PROCEED TO PINVILLE, DROP OFF ALONG THE ROAD, PROCEED TO BARAGWANATH TAXI RANK, DROP OFF AND LOAD. AND RETURN THE SAME ROUTE
- 7.1.1.2 WESTONARIA MAIN TAXI RANK (DAVIES STREET) (Origin), KLOOF MINE TAXI RANK (Destination) -GPWRDMGWTS0510(1000VO1001GX00050404)FROM WESTONARIA DAVIES STREET TAXI RANK, LOAD, TURN LEFT INTO PRESIDENT STYN STREET, TURN RIGHT INTO VAN RIEBEECK STREET, TURN RIGHT INTO JAN BLIGNAUT STREET, THEN TURN RIGHT INTO N12 LEADING TO POTCHEFSTROOM, THEN TURN LEFT INTO A PRIVATE ROAD, DROP OFF AND PICK UP, TURN LEFT INTO BURNSKLOOF DRIVE, DROP OFF NEXT TO TOTAL GARAGE, PROCEED AND TURN LEFT INTO WATERKLOOF STREET, PROCEED PASS FOURWAY STOP, TURN RIGHT INTO BLOMSKLOOF DRIVE, PROCEED AND DROP OFF AND PICK UP AT SPAR, PROCEED AND TURN RIGHT INTO BUILIERSKLOOF STREET, DROP OFF, PROCEED AND TURN LEFT INTO PROTEA AVENUE, DROP OFF, TURN BACK AT PINE STREET AND RETURN ALONG PROTEA AVENUE, TURN LEFT INTO GLENHARVIE ROAD, PROCEED PASS KLOOF MINE MAIN OFFICES, PROCEED AND TURN LEFT INTO THE KLOOF OLD POST OFFICES, PROCEED AND TURN RIGHT INTO THE MINE MAIN GATE, PROCEED INTO THE MINE TAXI RANK, DROP OFF AND LOAD.RETURN THE SAME ROUTE
- 7.1.1.2 WESTONARIA MAIN TAXI RANK (DAVIES STREET) (Origin), RANDFONTEIN STATION MAIN TAXI RANK (Destination) - GPWRDMGWTS0526(1001GT1001G110050407)FROM FORBES STREET TAXI RANK, LOAD, PROCEED INTO FORBES STREET, PROCEED INTO BOTHA STREET, PROCEED UP TO EDWARDS STREET, TURN RIGHT INTO R28, PROCEED TO PEZVALLEY ROAD, DROP OFF, PROCEED TO SEGAETSHO ROAD DROP OFF, PROCEED TO NGQONYELA STREET, DROP OFF, PROCEED TO FOUR-WAY STOP, DROP OFF, PROCEED TO MAIN REEF ROAD IN RANDFONTEIN, TURN LEFT INTO TWEEDE STREET, TURN RIGHT INTO VILLAGE STREET, DROP OFF, PROCEED TO SUTHERLAND STREET, TURN LEFT INTO RANDFONTEIN STATION TAXI RANK, DROP OFF AND LOAD AND RETURN THE SAME ROUTE.
- 7.1.1.2 BEKKERSDAL MAIN TAXI RANK KHOMO-EA-HLABA (Origin), LEEUDOORN MINE TAXI RANK (Destination) -GPWRDMGWTS0511(1001H51001GY00051613)FROM BEKKERSDAL MAIN TAXI RANK, LOAD, TURN RIGHT INTO KHOMO-EA-HLABA STREET, PROCEED TO R28 ROAD, TURN LEFT INTO R28, THEN TURN RIGHT INTO N12, LEADING TO POTCHEFSTROOM, THEN TURN LEFT INTO A PRIVATE ROAD, DROP OFF AND LOAD, PROCEED PASS GLENHARVIE, THEN TURN RIGHT INTO A PRIVATE ROAD LEADING TO LEEUDORN MINE TAXI RANK DROP OFF AND LOAD AND RETURN THE SAME ROUTE.
- 7.1.1.2 BEKKERSDAL MAIN TAXI RANK KHOMO-EA-HLABA (Origin), KLOOF MINE TAXI RANK (Destination) -GPWRDMGWTS0519(1001H51001GX00050378)FROM BEKKERSDAL MAIN RANK INTO KHOMO-EA-HLABA STREET, LOAD, TURN LEFT INTO R28, PROCEED PAST SIMUNYE SETTLEMENT INTO FOURWAY STOP, THEN TURN RIGHT INTO N12, PROCEED TILL PROTEA, DROP OFF AND LOAD ALONG THE ROAD, PROCEED TILL LIBANON PRIVATE ROAD, DROP OFF AND PICK UP ALONG THE ROAD, PROCEED AND TURN LEFT INTO GLENHARVIE PRIVATE ROAD, PROCEED AND TURN LEFT INTO BARNSKLOOF DRIVE, DROP OFF AND PICK UP NEXT TO TOTAL GARAGE, PROCEED AND DROP OFF ALONG THE ROAD TILL STOP SIGN, THEN TURN LEFT INTO WATERSKLOOF STREET, PROCEED PASSING FOUR-WAY STOP, TURN RIGHT INTO BLOMSKLOOF STREET, DROP OFF AND PICK UP AT SPAR, PROCEED AND TURN RIGHT INTO DEVILLIERS KLOOF STREET, DROP OFF AND PICK UP TILL T-JUNCTION, TURN LEFT INTO PROTEA STREET, PROCEED AND DROP OFF/PICK UP TILL PINE STREET AND RETURN THE SAME ROUTE, TURN LEFT INTO GLENHARVIE/KLOOF PRIVATE ROAD, PROCEED PASS KLOOF MINE OFFICES, DROP OFF AND PICK UP ALONG THE ROAD, PROCEED TO THREE WAY STOP AND TURN LEFT INTO KLOOF MINE TAXI RANK, DROP OFF AND LOAD AND BACK THE SAME ROUTE.
- 7.1.1.3 BEKKERSDAL MAIN TAXI RANK KHOMO-EA-HLABA (Origin), ELISBURG MINE TAXI RANK (Destination) -GPWRDMGWTS0518(1000141001GW00050379)FROM BEKKERSDAL MAIN RANK INTO KHOMO-EA-HLABA STREET, LOAD; PROCEED TO R28 ROAD, TURN LEFT INTO R28, THEN PROCEED STRAIGHT AND CROSS THE FOUR WAY STOP, DROP OFF AND PICK UP, THEN TURN RIGHT INTO A ROAD WHICH PASSES HILLSHAVEN, THEN TURN LEFT INTO A ROAD LEADING TOWARD THE MINE AND TURN LEFT INTO A PRIVATE MINE ROAD LEADING TO ELISBURG MINE RANK AND RETURN THE SAME ROUTE
- 7.1.1.3 WESTONARIA MAIN TAXI RANK (DAVIES STREET) (Origin), LIBANON MINE TAXI RANK (Destination) -

GPWRDMGWTS0514(1000VO1001GZ00051614)FROM WESTONARIA DAVIES STREET TAXI RANK, LOAD, TURN LEFT INTO PRESIDENT STYN STREET, TURN RIGHT INTO BOTHA STREET WHICH JOINS BRIDGES STREET, THEN PROCEED STRAIGHT TO LIBANON MINE TAXI RANK. DROP OFF AND LOAD. AND RETURN THE SAME ROUTE

- 7.1.1.3 WESTONARIA MAIN TAXI RANK (DAVIES STREET) (Origin), CARLETONVILLE MAIN TAXI RANK (Destination) -GPWRDMGWTS0528(1000VO10000M10051617)FROM DAVIES STREET TAXI RANK, LOAD, PROCEED INTO ALLEN STREET, TURN RIGHT INTO BOTHA STREET, TURN LEFT INTO LIBANON GOLD MINE PRIVATE ROAD, THEN TURN RIGHT INTO N12 (JOHANNESBURG-POTCHEFSTROOM ROAD), THEN TURN RIGHT INTO R501, PROCEED PASS COROBRICK, DROP OFF, PROCEED TO EAST-DRIEFONTEIN ROAD, DROP OFF, PROCEED TO WEST-DRIEFONTEIN ROAD, DROP OFF, PROCEED TO FOUR WAY STOP, TURN INTO AGNEW STREET, PROCEED OVER RAILWAY LINE INTO AGATE STREET, PROCEED PASS ANNAN ROAD, THEN TURN INTO ONYX AVENUE, THEN TURN LEFT INTO CARLETONVILLE TAXI RANK, DROP OFF AND LOAD. AND BACK SAME ROUTE.
- 7.1.1.3 BEKKERSDAL MAIN TAXI RANK KHOMO-EA-HLABA (Origin), LIBANON MINE TAXI RANK (Destination) -GPWRDMGWTS0513(1001H51001GZ00050376)FROM BEKEKRSDAL MAIN RANK, LOAD, TURN LEFT INTO KHOMO-EA-HLABA STREET, PROCEED TO R28 ROAD,TURN LEFT INTO R28, TURN RIGHT INTO VANDERBIJL STREET, TURN LEFT AND PROCEED OVER THE RAIL-WAY CROSSING,THEN TURN RIGHT AND LEFT THEN PROCEED STRAIGHT AND TURN RIGHT INTO BRIDGES STREET, PROCEED STRAIGHT TO LIBANON MINE TAXI RANK, DROP OFF AND LOAD RETURN USING SAME ROUTE BACK TO BEKKERSDAL
- 7.1.1.3 BEKKERSDAL MAIN TAXI RANK KHOMO-EA-HLABA (Origin), POORTJIE MAIN TAXI RANK (Destination) -GWRDMGWTS0539(1001H51001H000050377)FROM BEKKERSDAL KHOMO-EA-HLABA TAXI RANK, LOAD, TURN LEFT INTO KHOMO-EA-HLABA STREET, PROCEED AND TURN LEFT INTO R28, PROCEED PASS FOURWAY STOP (JHB-POTCH), PROCEED ON R28 AND ENTER POORTJIE MAIN TAXI RANK, DROP OFF AND LOAD AND BACK USING SAME ROUTE TO BEKKERSDAL VIA WESTONARIA
- 1) AOGPGP0110177 2) Rahlile Hendrietta Mngomyama 5 5310101351086

AND RETURN THE SAME ROUTE

4) not available New OL

 Room 95 Hostel, Bekkersdal, Westonaria, 1779 GREATER WESTONARIA TRANSPORT SERVICES
 1 x 14 (Seating) Gazette Number: WR30 (18 Apr 2012)

6)

- 7.1.) Proposed List of Routes
- 7.1.1.) Minibus taxi-type service
- 7.1.1.1. BEKKERSDAL MAIN TAXI RANK KHOMO-EA-HLABA (Origin), POORTJIE MAIN TAXI RANK (Destination) -GWRDMGWTS0539(1001H51001H000050377)FROM BEKKERSDAL KHOMO-EA-HLABA TAXI RANK, LOAD, TURN LEFT INTO KHOMO-EA-HLABA STREET, PROCEED AND TURN LEFT INTO R28, PROCEED PASS FOURWAY STOP (JHB-POTCH), PROCEED ON R28 AND ENTER POORTJIE MAIN TAXI RANK, DROP OFF AND LOAD AND BACK USING SAME ROUTE TO BEKKERSDAL VIA WESTONARIA
- 7.1.1.2. BEKKERSDAL MAIN TAXI RANK KHOMO-EA-HLABA (Origin), LIBANON MINE TAXI RANK (Destination) -GPWRDMGWTS0513(1001H51001GZ00050376)FROM BEKEKRSDAL MAIN RANK, LOAD, TURN LEFT INTO KHOMO-EA-HLABA STREET, PROCEED TO R28 ROAD,TURN LEFT INTO R28, TURN RIGHT INTO VANDERBIJL STREET, TURN LEFT AND PROCEED OVER THE RAIL-WAY CROSSING,THEN TURN RIGHT AND LEFT THEN PROCEED STRAIGHT AND TURN RIGHT INTO BRIDGES STREET, PROCEED STRAIGHT TO LIBANON MINE TAXI RANK, DROP OFF AND LOAD RETURN USING SAME ROUTE BACK TO BEKKERSDAL
- 7.1.1.3. WESTONARIA MAIN TAXI RANK (DAVIES STREET) (Origin), LIBANON MINE TAXI RANK (Destination) -GPWRDMGWTS0514(1000VO1001GZ00051614)FROM WESTONARIA DAVIES STREET TAXI RANK, LOAD, TURN LEFT INTO PRESIDENT STYN STREET, TURN RIGHT INTO BOTHA STREET WHICH JOINS BRIDGES STREET, THEN PROCEED STRAIGHT TO LIBANON MINE TAXI RANK. DROP OFF AND LOAD.
- 7.1.1.4. WESTONARIA MAIN TAXI RANK (DAVIES STREET) (Origin), CARLETONVILLE MAIN TAXI RANK (Destination) -GPWRDMGWTS0528(1000VO10000M10051617)FROM DAVIES STREET TAXI RANK, LOAD, PROCEED INTO ALLEN STREET, TURN RIGHT INTO BOTHA STREET, TURN LEFT INTO LIBANON GOLD MINE PRIVATE ROAD, THEN TURN RIGHT INTO N12 (JOHANNESBURG-POTCHEFSTROOM ROAD), THEN TURN RIGHT INTO R501, PROCEED PASS COROBRICK, DROP OFF, PROCEED TO EAST-DRIEFONTEIN ROAD, DROP OFF, PROCEED TO WEST-DRIEFONTEIN ROAD, DROP OFF, PROCEED TO FOUR WAY STOP, TURN INTO AGNEW STREET,

PROCEED OVER RAILWAY LINE INTO AGATE STREET, PROCEED PASS ANNAN ROAD, THEN TURN INTO ONYX AVENUE, THEN TURN LEFT INTO CARLETONVILLE TAXI RANK, DROP OFF AND LOAD. AND BACK SAME ROUTE.

- 7.1.1.5. BEKKERSDAL MAIN TAXI RANK KHOMO-EA-HLABA (Origin), ELISBURG MINE TAXI RANK (Destination) -GPWRDMGWTS0518(1000141001GW00050379)FROM BEKKERSDAL MAIN RANK INTO KHOMO-EA-HLABA STREET, LOAD; PROCEED TO R28 ROAD, TURN LEFT INTO R28, THEN PROCEED STRAIGHT AND CROSS THE FOUR WAY STOP, DROP OFF AND PICK UP, THEN TURN RIGHT INTO A ROAD WHICH PASSES HILLSHAVEN, THEN TURN LEFT INTO A ROAD LEADING TOWARD THE MINE AND TURN LEFT INTO A PRIVATE MINE ROAD LEADING TO ELISBURG MINE RANK AND RETURN THE SAME ROUTE
- 7.1.1.6. BEKKERSDAL MAIN TAXI RANK KHOMO-EA-HLABA (Origin), KLOOF MINE TAXI RANK (Destination) -GPWRDMGWTS0519(1001H51001GX00050378)FROM BEKKERSDAL MAIN RANK INTO KHOMO-EA-HLABA STREET, LOAD, TURN LEFT INTO R28, PROCEED PAST SIMUNYE SETTLEMENT INTO FOURWAY STOP, THEN TURN RIGHT INTO N12, PROCEED TILL PROTEA, DROP OFF AND LOAD ALONG THE ROAD, PROCEED TILL LIBANON PRIVATE ROAD, DROP OFF AND PICK UP ALONG THE ROAD, PROCEED AND TURN LEFT INTO GLENHARVIE PRIVATE ROAD, PROCEED AND TURN LEFT INTO BARNSKLOOF DRIVE, DROP OFF AND PICK UP NEXT TO TOTAL GARAGE, PROCEED AND DROP OFF ALONG THE ROAD TILL STOP SIGN, THEN TURN LEFT INTO WATERSKLOOF STREET, PROCEED PASSING FOUR-WAY STOP, TURN RIGHT INTO BLOMSKLOOF STREET, DROP OFF AND PICK UP AT SPAR, PROCEED AND TURN RIGHT INTO BLOMSKLOOF STREET, DROP OFF AND PICK UP AT SPAR, PROCEED AND TURN RIGHT INTO DEVILLIERS KLOOF STREET, DROP OFF AND PICK UP TILL T-JUNCTION, TURN LEFT INTO PROTEA STREET, PROCEED AND DROP OFF/PICK UP TILL PINE STREET AND RETURN THE SAME ROUTE, TURN LEFT INTO GLENHARVIE/KLOOF PRIVATE ROAD, PROCEED PASS KLOOF MINE OFFICES, DROP OFF AND PICK UP ALONG THE ROAD, PROCEED TO THREE WAY STOP AND TURN LEFT INTO KLOOF MINE TAXI RANK, DROP OFF AND LOAD AND BACK THE SAME ROUTE.
- 7.1.1.7. WESTONARIA MAIN TAXI RANK (DAVIES STREET) (Origin), RANDFONTEIN STATION MAIN TAXI RANK (Destination) - GPWRDMGWTS0526(1001GT1001G110050407)FROM FORBES STREET TAXI RANK, LOAD, PROCEED INTO FORBES STREET, PROCEED INTO BOTHA STREET, PROCEED UP TO EDWARDS STREET, TURN RIGHT INTO R28, PROCEED TO PEZVALLEY ROAD, DROP OFF, PROCEED TO SEGAETSHO ROAD DROP OFF, PROCEED TO NGQONYELA STREET, DROP OFF, PROCEED TO FOUR-WAY STOP, DROP OFF, PROCEED TO MAIN REEF ROAD IN RANDFONTEIN, TURN LEFT INTO TWEEDE STREET, TURN RIGHT INTO VILLAGE STREET, DROP OFF, PROCEED TO SUTHERLAND STREET, TURN LEFT INTO RANDFONTEIN STATION TAXI RANK, DROP OFF AND LOAD AND RETURN THE SAME ROUTE.
- 7.1.1.8. BEKKERSDAL MAIN TAXI RANK KHOMO-EA-HLABA (Origin), LEEUDOORN MINE TAXI RANK (Destination) -GPWRDMGWTS0511(1001H51001GY00051613)FROM BEKKERSDAL MAIN TAXI RANK, LOAD, TURN RIGHT INTO KHOMO-EA-HLABA STREET, PROCEED TO R28 ROAD, TURN LEFT INTO R28, THEN TURN RIGHT INTO N12, LEADING TO POTCHEFSTROOM, THEN TURN LEFT INTO A PRIVATE ROAD, DROP OFF AND LOAD, PROCEED PASS GLENHARVIE, THEN TURN RIGHT INTO A PRIVATE ROAD LEADING TO LEEUDORN MINE TAXI RANK DROP OFF AND LOAD AND RETURN THE SAME ROUTE.
- 7.1.1.9. WESTONARIA MAIN TAXI RANK (DAVIES STREET) (Origin), KLOOF MINE TAXI RANK (Destination) -GPWRDMGWTS0510(1000VO1001GX00050404)FROM WESTONARIA DAVIES STREET TAXI RANK, LOAD, TURN LEFT INTO PRESIDENT STYN STREET, TURN RIGHT INTO VAN RIEBEECK STREET, TURN RIGHT INTO JAN BLIGNAUT STREET, THEN TURN RIGHT INTO N12 LEADING TO POTCHEFSTROOM, THEN TURN LEFT INTO A PRIVATE ROAD, DROP OFF AND PICK UP, TURN LEFT INTO BURNSKLOOF DRIVE, DROP OFF NEXT TO TOTAL GARAGE, PROCEED AND TURN LEFT INTO WATERKLOOF STREET, PROCEED PASS FOURWAY STOP, TURN RIGHT INTO BLOMSKLOOF DRIVE, PROCEED AND DROP OFF AND PICK UP AT SPAR, PROCEED AND TURN RIGHT INTO BLOMSKLOOF STREET, DROP OFF, PROCEED AND TURN LEFT INTO PROTEA AVENUE, DROP OFF, TURN BACK AT PINE STREET AND RETURN ALONG PROTEA AVENUE, TURN LEFT INTO GLENHARVIE ROAD, PROCEED PASS KLOOF MINE MAIN OFFICES, PROCEED AND TURN LEFT INTO KLOOF OLD POST OFFICES, PROCEED AND TURN RIGHT INTO THE MINE MAIN GATE, PROCEED INTO THE MINE TAXI RANK, DROP OFF AND LOAD.RETURN THE SAME ROUTE
- 7.1.1.1 WESTONARIA MAIN TAXI RANK (DAVIES STREET) (Origin), VENTERSPOST AND TOWNSHIP PICK UP POINT NEXT TO POST OFFICE (Destination) - GPWRDMGWTS0520(1001GU1001H100050406)FROM WESTONARIA FORBES RANK, LOAD, TURN LEFT INTO FORBES STREET, THEN LEFT INTO CONDRINGTON STREET, THEN RIGHT OVER THE RAILWAY CROSSING, PROCEED AND TURN LEFT INTO VANDERBIJL STREET, PROCEED STRAIGHT TO VENTERPOST MINE, DROP OFF AND LOAD, THEN PROCEED TO VENTERPOST TOWNSHIP, DROP OFF AND LOAD. AND RETURN THE SAME ROUTE.
- 7.1.1.1 WESTONARIA MAIN TAXI RANK (EDWARD STREET) (Origin), COOKE 3 MINE TAXI RANK (Destination) -

GPWRDMGWTS0527(1001GU1001HB10050405)FROM WESTONARIA EDWARD STREET MAIN TAXI RANK, LOAD, TURN RIGHT FORBES STREET, PROCEED AND TURN LEFT INTO VAN REEBIEK STREET, TURN LEFT INTO NEPTUNUS STREET, TURN RIGHT INTO R28, TURN LEFT INTO N12, PROCEED PASS SIMUNYE EXT 4, TURN LEFT INTO COOK SECTION PRIVATE RD, PROCEED ACROSS RAILWAY LINE, PROCEED AND ENTER COOK 3 MINE TAXI RANK, DROP OFF AND LOAD. RETURN THE SAME ROUTE

- 7.1.1.1 BEKKERSDAL MAIN TAXI RANK KHOMO-EA-HLABA (Origin), WESTERN AREAS MINE MAIN TAXI RANK (Destination) - GPWRDMGWTS0538(1000VO1001GV00050401)FROM BEKKERSDAL MAIN TAXI RANK, LOAD, TURN LEFT INTO KHOMO-EA-HLABA STREET, TURN LEFT INTO R28, PROCEED PAST SIMUNYE SETTLEMENT, TURN LEFT INTO N12, THEN TURN RIGHT INTO PRIVATE ROAD LEADING TO WESTERN AREAS MINE TAXI RANK, DROP OFF AND LOAD. AND RETURN THE SAME ROUTE
- 7.1.1.1 WESTONARIA MAIN TAXI RANK (DAVIES STREET) (Origin), POORTJIE MAIN TAXI RANK (Destination) -GPWRDMGWTS0515(1000VO1001H000050400)FROM WESTONARIA DAVIES STREET RANK, LOAD, PROCEED INTO PRESIDENT STREET, PROCEED INTO NEPTUNUS STREET, THEN TURN RIGHT INTO R28, PROCEED PASS FOUR WAY STOP, ALONG R28 DROP OFF, PROCEED TO ENGEN GARAGE DROP OFF AND PICK UP, PROCEED TO JACHFONTEIN, DROP OFF AND PICK UP, PROCEED AND TURN LEFT INTO A ROAD LEADING TO POORTJIE MAIN RANK, DROP OFF AND LOAD AND RETURN THE SAME ROUTE
- 7.1.1.1 WESTONARIA MAIN TAXI RANK (DAVIES STREET) (Origin), ELISBURG MINE TAXI RANK (Destination) -GPWRDMGWTS0509(1000VO1001GW00050402)FROM WESTONARIA DAVIES STREET RANK, LOAD, PROCEED INTO PRESIDENT STREET, PROCEED INTO VAN RIEBEECK STREET, PROCEED INTO NEPTUNUS STREET, THEN TURN RIGHT INTO R28, PROCEED PASS FOUR WAY STOP, DROP OFF AND PICK UP ALONG R28, PROCEED INTO R28 ROAD LEADING TO VEREENIGING, THEN TURN RIGHT INTO A PRIVATE ROAD PASSING HILLSHAVEN, DROP OFF AND PICK UP, THEN PROCEED INTO D1520 ROAD, TURN LEFT INTO A PRIVATE ROAD LEADING TO ELISBURG MINE TAXI RANK. DROP OFF AND LOAD AND RETURN THE SAME ROUTE.
- 7.1.1.1 WESTONARIA MAIN TAXI RANK (DAVIES STREET) (Origin), LENASIA & BARA STATION MAIN TAXI RANK (TRADE ROUTE MALL) (Destination) GPWRDMGWTS0522(1000VO1001H300050403)FROM WESTONARIA DAVIES STREET RANK, LOAD, PROCEED INTO PRESIDENT STREET, PROCEED INTO VAN RIEBEECK STREET, PROCEED INTO NEPUTUNUS STREET, TURN RIGHT INTO R28, THEN LEFT INTO N12, PROCEED TO ZUURBEKOM GARAGE, DROP OFF AND LOAD, PROCEED INTO R558, LEADING TO LENASIA, PROCEED OVER THE RAILWAY CROSSING, PROCEED TO TRADE ROUTE MALL MAIN RANK, DROP OFF BACK, RETURN BACK TO N12 LEADING TO JOHANNESBURG, THEN TURN LEFT INTO OLD POTCHEFSTROOM ROAD, PROCEED TO PROTEA GARDEN MALL, DROP OFF, PROCEED TO MOROKA POLICE STATION, DROP OFF ALONG THE ROAD, PROCEED TO PINVILLE, DROP OFF ALONG THE ROAD , PROCEED TO BARAGWANATH TAXI RANK, DROP OFF AND LOAD. AND RETURN THE SAME ROUTE
- 7.1.1.1 WESTONARIA MAIN TAXI RANK (DAVIES STREET) (Origin), LEEUDOORN MINE TAXI RANK (Destination) -GPWRDMGWTS0512(1000VO1001GY00050399)FROM WESTONARIA DAVIES STREET MAIN RANK, LOAD, TURN LEFT INTO PRESIDENT STEIN STREET, PROCEED AND TURN RIGHT INTO VAN BIEBEEK STREET, TURN RIGHT INTO JAN BLIGNAUT ROAD, PROCEED AND JOIN N12 LEADING TO POTCEFSTROOM, THEN TURN LEFT INTO A PRIVATE ROAD, DROP OFF AND LOAD, PROCEED PASS GLENHARVIE, THEN TURN RIGHT INTO A PRIVATE ROAD LEADING TO LEEUDORN MINE TAXI RANK, DROP OFF AND LOAD AND RETURN THE SAME ROUTE
- 7.1.1.1 BEKKERSDAL MAIN TAXI RANK KHOMO-EA-HLABA (Origin), RANDFONTEIN STATION MAIN TAXI RANK (Destination) - GPWRDMGWTS0525(1000141001G110050398)FROM KHOMO-EA-HLABA STREET, LOAD, TURN RIGHT INTO R28 TO RANDFONTEIN, PROCEED TO PELZVALLEY ROAD, DROP OFF AND PICK UP ALONG THE ROAD, PROCEED TO SEGAETSHO ROAD, DROP OFF AND PICK UP, PROCEED TO NGQONYELA STREET, DROP OFF AND PICK UP, PROCEED TO FOUR WAY STOP, DROP OFF, PROCEED TO RANDFONTEIN MAIN REEF ROAD, TURN LEFT INTO TWEEDE STREET, AND TURN RIGHT INTO VILLAGE STREET, DROP OFF, PROCEED TO SUTHERLAND STREET, TURN LEFT AND ENTER RANDFONTEIN STATION MAIN TAXI RANK, DROP OFF AND LOAD AND RETURN SAME ROUTE.
- 7.1.1.1 BEKKERSDAL MAIN TAXI RANK KHOMO-EA-HLABA (Origin), MACHAENENG TAXI RANK (Destination) -GPWRDMGWTS0547(1000141001H800050395)FROM BEKKERSDAL TAXI RANK, LOAD, TURN LEFT INTO KHOMO-EA-HLABA STREET, PROCEED AND TURN LEFT INTO R28 TO VEREENIGING, PROCEED AND PASS THE JHB-POTCH FOUR-WAY STOP. PROCEED ON R28 AND TURN LEFT INTO GOLDEN HIGHWAY, AND TURN RIGHT INTO EVATON. COLLECT HAWKERS FROM THE FOLLOWING ADDRESS – 293 AVENDAL RD, 276 BATES ROAD, 293 WEST ROAD, 380 AVONDAL ROAD, 277 AVONDAL RD BACK THE SAME ROUTE

- 7.1.1.1 BEKKERSDAL MAIN TAXI RANK KHOMO-EA-HLABA (Origin), CARLETONVILLE MAIN TAXI RANK (Destination) -GPWRDMGWTS0529(10001410000M10050393)FROM BEKKERSDAL TAXI RANK ON KHOMO-EA-HLABA STREET, LOAD, TURN LEFT INTO R28, PROCEED PAST SIMUNYE SETTLEMENT UNTIL FOURWAY STOP (JOHANNESBURG-POTCHEFSTROOM). TURN RIGHT INTO N12 WEST, PROCEED AND TURN RIGHT INTO R501, PROCEED TO COROBRICK, DROP OFF, PROCEED TO EAST-DRIEFONTEIN ROAD, DROP OFF, PROCEED TO WEST-DRIEFONTEIN ROAD, DROP OFF, PROCEED TO FOURWAY STOP, TURN RIGHT INTO AGNEW ROAD, PROCEED OVER RAILWAY LINE INTO AGATE STREET, PROCEED PASS ANNAN ROAD, THEN TURN INTO ONXY AVENUE, AND THEN TURN LEFT INTO CARLETONVILLE TAXI RANK, DROP OFF AND LOAD AND BACK THE SAME ROUTE
- 7.1.1.2 BEKKERSDAL MAIN TAXI RANK KHOMO-EA-HLABA (Origin), JOHANNESBURG WANDERES MAIN RANK (Destination) - GPWRDMGWTS0524(1000141001H600050394)FROM BEKKERSDAL TAXI RANK, LOAD, PROCEED INTO KHOMO-EA-HLABA STREET, PROCEED PASS BEKKERSDAL WEST CLINIC UNTIL STOP SIGN, TURN RIGHT INTO R28. AT THE FOUR-WAY STOP, TURN LEFT INTO N12, PROCEED PASS ZUURBEKOM GARAGE, DROP OFF AND PICK UP, PROCEED TO LENZ N12 ROBOT, DROP OFF ALONG THE ROAD, PROCEED PASS THE SOWETO TURN-OFF, PROCEED ON N12, TURN LEFT INTO M2 EAST AND THEN TURN INTO RISSIK STREET. TURN RIGHT INTO BREE STREET AND THEN TURN LEFT INTO WANDERERS STREET, PROCEED AND ENTER WANDERES TAXI RANK. DROP OFF AND LOAD AND BACK THE SAME ROUTE.
- 7.1.1.2 WESTONARIA MAIN TAXI RANK (FORGES STREET) (Origin), RANDFONTEIN STATION MAIN TAXI RANK (Destination) - GPWRDMGWTS0501(1001GT1001G110050397)FROM WESTONARIA FORBES STREET MAIN TAXI RANK, LOAD, PROCEED INTO FORBES STREET, PROCEED INTO BOTHA STREET, PROCEED TO EDWARD STREET, PROCEED INTO R28, DROP-OFF AND LOAD NEXT TO SEGAETSHO ROAD, PROCEED TO NGQONYELA STREET, DROP -OFF AND PICK UP, PROCEED TO FOUR WAYS STOP, DROP OFF, PROCEED TO RANDFONTEIN MAIN REEF ROAD AND THEN TURN LEFT INTO TWEEDE STREET, TURN RIGHT INTO VILLAGE STREET, DROP OFF, PROCEED TO SUTHERLAND STREET, TURN RIGHT INTO RANDFONTEIN STATION MAIN TAXI RANK, DROP OFF AND LOAD. RETURN THE SAME ROUTE
- 7.1.1.2 BEKKERSDAL MAIN TAXI RANK KHOMO-EA-HLABA (Origin), WESTONARIA MAIN TAXI RANK (EDWARD STREET) (Destination) - GPWRDMGWTS0505(1000141001GU00050392)FROM BEKKERSDAL MAIN TAXI RANK, LOAD, TURN RIGHT INTO KHOMO-EA-HLABA STREET, PROCEED AND TURN LEFT INTO R28, PROCEED AND TURN RIGHT INTO VAN DER BEIJL STREET. DROP OFF AND PICK UP, PROCEED TO GRINAKER, DROP OFF AND PICK UP, THEN TURN LEFT TO RAILWAY CROSSING, THEN TURN RIGHT INTO INDUSTRIAL AREA INTO DARFCALL STREET, PROCEED AND TURN LEFT INTO EDWARD AVENUE, PROCEED AND TURN RIGHT INTO THE WESTONARIA EDWARD STREET TAXI RANK. DROP OFF AND LOAD.

RETURN THE SAM EROUTE

ALTERNATIVELY: FROM R28, DROP OFF AT REAKAGA ROAD, PROCEED AND TURN BACK INTO EDWARD STREET, PROCEED ON EDWARD AND DROP OFF ALONG THE ROAD, PROCEED UNTIL YOU EBTER THE WESTONARION EDWARD STREET TAXI RANK

RETURN: TURN RIGHT INTO FORBES STREET, TURN LEFT INTO BOTHA STREET, TURN RIGHT INTO EDWARD STREET, AND PROCEED THROUGH THE SAME ROUTE TO BEKKERSDAL MAIN TAXI RANK.

- 7.1.1.2 BEKKERSDAL MAIN TAXI RANK KHOMO-EA-HLABA (Origin), WESTERN AREAS MINE MAIN TAXI RANK (Destination) - GPWRDMGWTS0517(1000141001GV00050391)FROM BEKKERSDAL MAIN RANK KHOMO-EA-HLABA STREET, LOAD,TURN LEFT INTO R28 PROCEED, PROCEED PAST SIMUNYE SETTLEMENT, PROCEED TO FOUR WAY STOP, DROP OFF AND LOAD THEN TURN LEFT INTO N12, THEN TURN RIGHT INTO A PRIVATE ROAD LEADING STRAIGHT TO WESTERN AREAS MINE TAXI RANK, DROP OFF AND LOAD AND RETURN THE SAME ROUTE
- 7.1.1.2 BEKKERSDAL MAIN TAXI RANK KHOMO-EA-HLABA (Origin), LENASIA & BARA MAIN TAXI RANK (STATRADE ROUTE MALL) (Destination) - GPWRDMGWTS0521(1000141001H200050390)FROM BEKKERSDAL MAIN RANK, RIGHT INTO KHOMO-EA-HLABA STREET, LOAD, THEN TURN LEFT INTO R28, THEN TURN LEFT INTO N12 LEADING TO JOHANNESBURG, THEN TURN RIGHT INTO R558 LEADING TO LENASIA, THEN TURN LEFT AND PROCEED OVER THE RAILWAY CROSSING, PROCEED TO MAIN RANK TRADE ROUTE MALL, DROP OFF, THEN BACK TO N12 LEADING TO JOHANNESBURG, THEN TURN LEFT INTO OLD POTCHEFSTROOM ROAD, STRAIGHT, PASS PROTEA GARDENS MALL, DROP OFF, PROCEED TO MOROKA POLICE STATION, DROP OFF ALONG THE ROAD, PROCEED TO PIMVILLE, DROP OFF, PROCEED TO BARAGWANATH TAXI RANK, DROP OFF AND LOAD AND RETURN THE SAME ROUTE.

7.1.1.2 BEKKERSDAL MAIN TAXI RANK KHOMO-EA-HLABA (Origin), COOKE 1, 2,3 & DOORNKOP MINE TAXI RANK

(Destination) - GPWRDMGWTS0530(1000141001HA10050389)FROM BEKKERSDAL MAIN RANK, LOAD, TURN LEFT INTO KHOMO-EA-HLABA STREET, TURN LEFT INTO PANYA-PANYA STREET, THEN PROCEED TOWARDS THE NORTH-WEST, EXIT INTO THE ROAD BETWEEN R28 & R559, THEN TURN RIGHT INTO COOKE 2 MINE RANK, DROP OFF AND LOAD, PROCEED TO COOKE 3 MINE RANK, DROP OFF AND LOAD, PROCEED TO COOKE 1 MINE RANK, DROP OFF AND LOAD, RETURN BACK TO R559, PROCEED AND TURN LEFT INTO R558, PROCEED AND RETURN THE SAME ROUTE TO BEKKERSDAL

- 7.1.1.2 BEKKERSDAL MAIN TAXI RANK KHOMO-EA-HLABA (Origin), LERATON HOSPITAL TAXI RANK (Destination) -GPWRDMGWTS0531(1000141001H910050388)FROM BEKKERSDAL MAIN RANK, LOAD, TURN LEFT INTO KHOMO-EA-HLABA STREET, TURN LEFT INTO PANYA-PANYA STREET, PROCEED TO THE NORTH WEST EXIT, TURN RIGHT INTO THE ROAD BETWEEN R28 & R558, THEN STRAIGHT AND TURN LEFT INTO R559. THEN STRAIGHT AND PASS A FOURWAY STOP, AND LEFT INTO LERATONG HOSPITAL MAIN TAXI RANK, DROP OFF AND LOAD. AND RETURN SAME ROUTE
- 7.1.1.2 BEKKERSDAL MAIN TAXI RANK KHOMO-EA-HLABA (Origin), VENTERSPOST AND TOWNSHIP PICK UP POINT NEXT TO POST OFFICE (Destination) - GPWRDMGWTS0532(1000141001H100050387)FROM BEKKERSDAL MAIN RANK, LOAD, TURN LEFT INTO KHOMO-EA-HLABA STREET, PROCEED STRAIGHT AND PASS THE R28, TURN RIGHT INTO A ROAD LEADING TO VENTERSPOST, PROCEED AND DROP OFF AT STOP SIGN, TURN RIGHT INTO VENTERSPOST PRIVATE ROAD, PROCEED AND ENTER VENTERSPOST TOWNSHIP TEMPORARY TAXI RANK NEXT TO POST OFFICE, DROP OFF AND LOAD. RETURN BACK THE SAME ROUTE
- 7.1.1.2 BEKKERSDAL MAIN TAXI RANK KHOMO-EA-HLABA (Origin), CARLETONVILLE MAIN TAXI RANK (Destination) -GPWRDMGWTS0535(10001410000M10050385)FROM BEKKERSDAL MAIN RANK, LOAD, TURN LEFT INTO KHOMO-EA-HLABA STREET, PROCEED AND TURN LEFT INTO R28, PROCEED TILL FOUR-WAY STOP (JHB-POTCH), TURN RIGHT INTO N12 WEST, PROCEED AND TURN RIGHT INTO R501, PROCEED UNTIL FOUR-WAY STOP, TURN RIGHT INTO ADNEW STREET, PROCEED OVER RAILWAY LINE INTO AGATE STREET, PROCEED ACROSS ANNAN ROAD, PROCEED INTO ONXY AVENUE, THEN TURN LEFT INTO CARLETONVILLE TAXI RANK, DROP OFF AND LOAD AND BACK THE SAME ROUTE
- 7.1.1.2 BEKKERSDAL MAIN TAXI RANK KHOMO-EA-HLABA (Origin), ELISBURG MINE TAXI RANK (Destination) -GPWRDMGWTS0537(1000141001GW00050386)FROM BEKKERSDAL MAIN RANK, LOAD, TURN LEFT INTO KHOMO-EA-HLABA STREET, PROCEED AND TURN LEFT INTO R28,TURN RIGHT INTO N12, PROCEED STRAIGHT UNTIL TURNING RIGHT INTO ROAD PASSING HILLSHAVEN, TURN LEFT INTO ROAD LEADING TO ELISBURG MINE TAXI RANK, DROP OFF AND LOAD AND RETURN BACK TO BEKKERSDAL PASS WESTONARIA
- 7.1.1.3 BEKKERSDAL MAIN TAXI RANK KHOMO-EA-HLABA (Origin), LEEUDOORN MINE TAXI RANK (Destination) -GPWRDMGWTS0533(1000141001GY00050382)FROM BEKKERSDAL MAIN RANK, LOAD, TURN LEFT INTO KHOMO-EA-HLABA STREET, PROCEED AND TURN LEFT INTO R28, THEN TURN RIGHT INTO N12, TURN LEFT INTO PRIVATE ROAD PASSING GLENHARVIE, THEN TURN RIGHT INTO LEEUDORN MINE TAXI RANK, DROP OFF AND LOAD. AND RETURN SAME ROUTE
- 7.1.1.3 BEKKERSDAL MAIN TAXI RANK KHOMO-EA-HLABA (Origin), KLOOF MINE TAXI RANK (Destination) -GWRDMGWTS0536(1000141001GX00050384)FROM BEKKERSDAL MAIN RANK, LOAD, TURN LEFT INTO KHOMO-EA-HLABA STREET, PROCEED AND TURN LEFT INTO R28, TURN RIGHT INTO N12, THEN TURN LEFT INTO ROAD PASSING GLENHARVIE, THEN TURN LEFT INTO PRIVATE ROAD LEADING STRAIGHT TO KLOOF MINE TAXI RANK, DROP OFF AND LOAD AND RETURN BACK SAME ROUTE
- 7.1.1.3 BEKKERSDAL MAIN TAXI RANK KHOMO-EA-HLABA (Origin), LIBANON MINE TAXI RANK (Destination) -GPWRDMGWTS0534(1000141001GZ00050383)FROM BEKEKRSDAL MAIN RANK, LOAD, TURN LEFT INTO KHOMO-EA-HLABA STREET, PROCEED AND TURN LEFT INTO R28, TURN RIGHT INTO VANDERBIJL STREET, TURN LEFT AND PROCEED OVER RAILWAY LINE, TURN RIGHT INTO BRIDGES STREET, THEN PROCEED STRAIGHT TO LIBANON MINE TAXI RANK, DROP OFF AND LOAD RETURN USING SAME ROUTE BACK TO BEKKERSDAL
- 7.1.1.3 WESTONARIA MAIN TAXI RANK (DAVIES STREET) (Origin), WESTERN AREAS MINE MAIN TAXI RANK (Destination) - GPWRDMGWTS0508(1000141001GV00050381)FROM WESTONARIA DAVIES STREET RANK, LOAD, PROCEED INTO PRESIDENT STREET, PROCEED INTO VAN RIEBECK STREET, PROCEED INTO NEPTUNUS STREET, THEN TURN RIGHT INTO R28, PROCEED AND TURN LEFT INTO N12, THEN TURN RIGHT INTO A PRIVATE ROAD LEADING STRAIGHT TO WESTERN AREAS MINE TAXI RANK, DROP OFF AND LOAD AND RETURN THE SAME 28

ROUTE.

7.1.1.3 BEKKERSDAL MAIN TAXI RANK KHOMO-EA-HLABA (Origin), POORTJIE MAIN TAXI RANK (Destination) -GPWRDMGWTS0516(1000141001H000050380)FROM BEKKERSDAL MAIN RANK KHOMO-EA-HLABA STREET, LOAD, TURN LEFT INTO R28, PROCEED PAST SIMUNYE SETTLEMENT, PROCEED PASS FOUR WAY STOP, PROCEED ALONG R28 TO ENGEN GARAGE, DROP OFF AND PICK UP, THEN PROCEED STRAIGHT ALONG A ROAD LEADING TO VEREENIGING THEN TURN LEFT INTO A ROAD LEADING TO POORTJIE TAXI RANK, DROP OFF AND LOAD AND RETURN THE SAME ROUTE.

- 1) AOGPGP0110033 2) L E KALI 6412235838084
- 3) 17 THORP STREET, WESTONAREA. JOHANNESBURG, 1779 GREATER WESTONARIA TRANSPORT SERVICES 5) 1 x 14 (Seating)

Gazette Number: WR30 (18 Apr 2012)

- 4) not available New OL
- 6)
- 7.1.) Proposed List of Routes
- 7.1.1.) Minibus taxi-type service
- 7.1.1.1. BEKKERSDAL MAIN TAXI RANK KHOMO-EA-HLABA (Origin), POORTJIE MAIN TAXI RANK (Destination) -GPWRDMGWTS0516(1000141001H000050380)FROM BEKKERSDAL MAIN RANK KHOMO-EA-HLABA STREET, LOAD, TURN LEFT INTO R28, PROCEED PAST SIMUNYE SETTLEMENT, PROCEED PASS FOUR WAY STOP, PROCEED ALONG R28 TO ENGEN GARAGE, DROP OFF AND PICK UP, THEN PROCEED STRAIGHT ALONG A ROAD LEADING TO VEREENIGING THEN TURN LEFT INTO A ROAD LEADING TO POORTJIE TAXI RANK, DROP OFF AND LOAD AND RETURN THE SAME ROUTE.
- 7.1.1.2. WESTONARIA MAIN TAXI RANK (DAVIES STREET) (Origin), WESTERN AREAS MINE MAIN TAXI RANK (Destination) GPWRDMGWTS0508(1000141001GV00050381)FROM WESTONARIA DAVIES STREET RANK, LOAD, PROCEED INTO PRESIDENT STREET, PROCEED INTO VAN RIEBECK STREET, PROCEED INTO NEPTUNUS STREET, THEN TURN RIGHT INTO R28, PROCEED AND TURN LEFT INTO N12, THEN TURN RIGHT INTO A PRIVATE ROAD LEADING STRAIGHT TO WESTERN AREAS MINE TAXI RANK, DROP OFF AND LOAD AND RETURN THE SAME ROUTE
- 7.1.1.3. BEKKERSDAL MAIN TAXI RANK KHOMO-EA-HLABA (Origin), LEEUDOORN MINE TAXI RANK (Destination) -GPWRDMGWTS0533(1000141001GY00050382)FROM BEKKERSDAL MAIN RANK, LOAD, TURN LEFT INTO KHOMO-EA-HLABA STREET, PROCEED AND TURN LEFT INTO R28, THEN TURN RIGHT INTO N12, TURN LEFT INTO PRIVATE ROAD PASSING GLENHARVIE, THEN TURN RIGHT INTO LEEUDORN MINE TAXI RANK, DROP OFF AND LOAD. AND RETURN SAME ROUTE
- 7.1.1.4. BEKKERSDAL MAIN TAXI RANK KHOMO-EA-HLABA (Origin), LIBANON MINE TAXI RANK (Destination) -GPWRDMGWTS0534(1000141001GZ00050383)FROM BEKEKRSDAL MAIN RANK, LOAD, TURN LEFT INTO KHOMO-EA-HLABA STREET, PROCEED AND TURN LEFT INTO R28, TURN RIGHT INTO VANDERBIJL STREET, TURN LEFT AND PROCEED OVER RAILWAY LINE, TURN RIGHT INTO BRIDGES STREET, THEN PROCEED STRAIGHT TO LIBANON MINE TAXI RANK, DROP OFF AND LOAD RETURN USING SAME ROUTE BACK TO BEKKERSDAL
- 7.1.1.5. BEKKERSDAL MAIN TAXI RANK KHOMO-EA-HLABA (Origin), KLOOF MINE TAXI RANK (Destination) -GWRDMGWTS0536(1000141001GX00050384)FROM BEKKERSDAL MAIN RANK, LOAD, TURN LEFT INTO KHOMO-EA-HLABA STREET, PROCEED AND TURN LEFT INTO R28, TURN RIGHT INTO N12, THEN TURN LEFT INTO ROAD PASSING GLENHARVIE, THEN TURN LEFT INTO PRIVATE ROAD LEADING STRAIGHT TO KLOOF MINE TAXI RANK, DROP OFF AND LOAD AND RETURN BACK SAME ROUTE
- 7.1.1.6. BEKKERSDAL MAIN TAXI RANK KHOMO-EA-HLABA (Origin), CARLETONVILLE MAIN TAXI RANK (Destination) -GPWRDMGWTS0535(10001410000M10050385)FROM BEKKERSDAL MAIN RANK, LOAD, TURN LEFT INTO KHOMO-EA-HLABA STREET, PROCEED AND TURN LEFT INTO R28, PROCEED TILL FOUR-WAY STOP (JHB-POTCH), TURN RIGHT INTO N12 WEST, PROCEED AND TURN RIGHT INTO R501, PROCEED UNTIL FOUR-WAY STOP, TURN RIGHT INTO ADNEW STREET, PROCEED OVER RAILWAY LINE INTO AGATE STREET, PROCEED ACROSS ANNAN ROAD, PROCEED INTO ONXY AVENUE, THEN TURN LEFT INTO CARLETONVILLE TAXI RANK. DROP OFF AND LOAD AND BACK THE SAME ROUTE
- 7.1.1.7. BEKKERSDAL MAIN TAXI RANK KHOMO-EA-HLABA (Origin), ELISBURG MINE TAXI RANK (Destination) -GPWRDMGWTS0537(1000141001GW00050386)FROM BEKKERSDAL MAIN RANK, LOAD, TÜRN LEFT INTO KHOMO-EA-HLABA STREET, PROCEED AND TURN LEFT INTO R28, TURN RIGHT INTO N12, PROCEED STRAIGHT UNTIL TURNING RIGHT INTO ROAD PASSING HILLSHAVEN, TURN LEFT INTO ROAD LEADING TO ELISBURG MINE TAXI RANK, DROP OFF AND LOAD AND RETURN BACK TO BEKKERSDAL PASS WESTONARIA
- 7.1.1.8. BEKKERSDAL MAIN TAXI RANK KHOMO-EA-HLABA (Origin), VENTERSPOST AND TOWNSHIP PICK UP POINT NEXT TO POST OFFICE (Destination) GPWRDMGWTS0532(1000141001H100050387)FROM BEKKERSDAL MAIN RANK, LOAD, TURN LEFT INTO KHOMO-EA-HLABA STREET, PROCEED STRAIGHT AND PASS THE R28, TURN RIGHT INTO A ROAD LEADING TO VENTERSPOST, PROCEED AND DROP OFF AT STOP SIGN, TURN RIGHT INTO VENTERSPOST PRIVATE ROAD, PROCEED AND ENTER VENTERSPOST TOWNSHIP TEMPORARY TAXI RANK NEXT TO POST OFFICE, DROP OFF AND LOAD. RETURN BACK THE SAME ROUTE

7.1.1.9. BEKKERSDAL MAIN TAXI RANK KHOMO-EA-HLABA (Origin), LERATON HOSPITAL TAXI RANK (Destination) -GPWRDMGWTS0531(1000141001H910050388)FROM BEKKERSDAL MAIN RANK, LOAD, TURN LEFT INTO KHOMO-EA-HLABA STREET, TURN LEFT INTO PANYA-PANYA STREET, PROCEED TO THE NORTH WEST EXIT, TURN RIGHT INTO THE ROAD BETWEEN R28 & R558, THEN STRAIGHT AND TURN LEFT INTO R559. THEN STRAIGHT AND PASS A FOURWAY STOP, AND LEFT INTO LERATONG HOSPITAL MAIN TAXI RANK, DROP OFF AND LOAD. AND RETURN SAME ROUTE

7.1.1.1 BEKKERSDAL MAIN TAXI RANK KHOMO-EA-HLABA (Origin), COOKE 1, 2,3 & DOORNKOP MINE TAXI RANK (Destination) - GPWRDMGWTS0530(1000141001HA10050389)FROM BEKKERSDAL MAIN RANK, LOAD, TURN LEFT INTO KHOMO-EA-HLABA STREET, TURN LEFT INTO PANYA-PANYA STREET, THEN PROCEED TOWARDS THE NORTH-WEST, EXIT INTO THE ROAD BETWEEN R28 & R559, THEN TURN RIGHT INTO COOKE 2 MINE RANK, DROP OFF AND LOAD, PROCEED TO COOKE 3 MINE RANK, DROP OFF AND LOAD,PROCEED TO COOKE 1 MINE RANK, DROP OFF AND LOAD,RETURN BACK TO R559, PROCEED AND TURN LEFT INTO R558, PROCEED AND RETURN THE SAME ROUTE TO BEKKERSDAL

- 7.1.1.1 BEKKERSDAL MAIN TAXI RANK KHOMO-EA-HLABA (Origin), LENASIA & BARA MAIN TAXI RANK (STATRADE ROUTE MALL) (Destination) - GPWRDMGWTS0521(1000141001H200050390)FROM BEKKERSDAL MAIN RANK, RIGHT INTO KHOMO-EA-HLABA STREET, LOAD, THEN TURN LEFT INTO R28, THEN TURN LEFT INTO N12 LEADING TO JOHANNESBURG, THEN TURN RIGHT INTO R558 LEADING TO LENASIA, THEN TURN LEFT AND PROCEED OVER THE RAILWAY CROSSING, PROCEED TO MAIN RANK TRADE ROUTE MALL, DROP OFF, THEN BACK TO N12 LEADING TO JOHANNESBURG, THEN TURN LEFT INTO OLD POTCHEFSTROOM ROAD, STRAIGHT, PASS PROTEA GARDENS MALL, DROP OFF, PROCEED TO MOROKA POLICE STATION, DROP OFF ALONG THE ROAD, PROCEED TO PIMVILLE, DROP OFF, PROCEED TO BARAGWANATH TAXI RANK, DROP OFF AND LOAD AND RETURN THE SAME ROUTE.
- 7.1.1.1 BEKKERSDAL MAIN TAXI RANK KHOMO-EA-HLABA (Origin), WESTERN AREAS MINE MAIN TAXI RANK (Destination) - GPWRDMGWTS0517(1000141001GV00050391)FROM BEKKERSDAL MAIN RANK KHOMO-EA-HLABA STREET, LOAD, TURN LEFT INTO R28 PROCEED, PROCEED PAST SIMUNYE SETTLEMENT, PROCEED TO FOUR WAY STOP, DROP OFF AND LOAD THEN TURN LEFT INTO N12, THEN TURN RIGHT INTO A PRIVATE ROAD LEADING STRAIGHT TO WESTERN AREAS MINE TAXI RANK, DROP OFF AND LOAD AND RETURN THE SAME ROUTE
- 7.1.1.1 BEKKERSDAL MAIN TAXI RANK KHOMO-EA-HLABA (Origin), WESTONARIA MAIN TAXI RANK (EDWARD STREET) (Destination) - GPWRDMGWTS0505(1000141001GU00050392)FROM BEKKERSDAL MAIN TAXI RANK, LOAD, TURN RIGHT INTO KHOMO-EA-HLABA STREET, PROCEED AND TURN LEFT INTO R28, PROCEED AND TURN RIGHT INTO VAN DER BEIJL STREET. DROP OFF AND PICK UP, PROCEED TO GRINAKER, DROP OFF AND PICK UP, THEN TURN LEFT TO RAILWAY CROSSING, THEN TURN RIGHT INTO INDUSTRIAL AREA INTO DARFCALL STREET, PROCEED AND TURN LEFT INTO EDWARD AVENUE, PROCEED AND TURN RIGHT INTO THE WESTONARIA EDWARD STREET TAXI RANK. DROP OFF AND LOAD.

RETURN THE SAM EROUTE

ALTERNATIVELY: FROM R28, DROP OFF AT REAKAGA ROAD, PROCEED AND TURN BACK INTO EDWARD STREET, PROCEED ON EDWARD AND DROP OFF ALONG THE ROAD, PROCEED UNTIL YOU EBTER THE WESTONARION EDWARD STREET TAXI RANK

RETURN: TURN RIGHT INTO FORBES STREET, TURN LEFT INTO BOTHA STREET, TURN RIGHT INTO EDWARD STREET, AND PROCEED THROUGH THE SAME ROUTE TO BEKKERSDAL MAIN TAXI RANK.

- 7.1.1.1 BEKKERSDAL MAIN TAXI RANK KHOMO-EA-HLABA (Origin), CARLETONVILLE MAIN TAXI RANK (Destination) -GPWRDMGWTS0529(10001410000M10050393)FROM BEKKERSDAL TAXI RANK ON KHOMO-EA-HLABA STREET, LOAD, TURN LEFT INTO R28, PROCEED PAST SIMUNYE SETTLEMENT UNTIL FOURWAY STOP (JOHANNESBURG-POTCHEFSTROOM). TURN RIGHT INTO N12 WEST, PROCEED AND TURN RIGHT INTO R501, PROCEED TO COROBRICK, DROP OFF, PROCEED TO EAST-DRIEFONTEIN ROAD, DROP OFF, PROCEED TO WEST-DRIEFONTEIN ROAD, DROP OFF, PROCEED TO FOURWAY STOP, TURN RIGHT INTO AGNEW ROAD, PROCEED OVER RAILWAY LINE INTO AGATE STREET, PROCEED PASS ANNAN ROAD, THEN TURN INTO ONXY AVENUE, AND THEN TURN LEFT INTO CARLETONVILLE TAXI RANK, DROP OFF AND LOAD AND BACK THE SAME ROUTE
- 7.1.1.1 BEKKERSDAL MAIN TAXI RANK KHOMO-EA-HLABA (Origin), JOHANNESBURG WANDERES MAIN RANK (Destination) - GPWRDMGWTS0524(1000141001H600050394)FROM BEKKERSDAL TAXI RANK, LOAD, PROCEED INTO KHOMO-EA-HLABA STREET, PROCEED PASS BEKKERSDAL WEST CLINIC UNTIL STOP SIGN, TURN RIGHT

INTO R28. AT THE FOUR-WAY STOP, TURN LEFT INTO N12, PROCEED PASS ZUURBEKOM GARAGE, DROP OFF AND PICK UP, PROCEED TO LENZ N12 ROBOT, DROP OFF ALONG THE ROAD, PROCEED PASS THE SOWETO TURN-OFF, PROCEED ON N12, TURN LEFT INTO M2 EAST AND THEN TURN INTO RISSIK STREET. TURN RIGHT INTO BREE STREET AND THEN TURN LEFT INTO WANDERERS STREET, PROCEED AND ENTER WANDERES TAXI RANK. DROP OFF AND LOAD AND BACK THE SAME ROUTE.

- 7.1.1.1 BEKKERSDAL MAIN TAXI RANK KHOMO-EA-HLABA (Origin), MACHAENENG TAXI RANK (Destination) -GPWRDMGWTS0547(1000141001H800050395)FROM BEKKERSDAL TAXI RANK, LOAD, TURN LEFT INTO KHOMO-EA-HLABA STREET, PROCEED AND TURN LEFT INTO R28 TO VEREENIGING, PROCEED AND PASS THE JHB-POTCH FOUR-WAY STOP. PROCEED ON R28 AND TURN LEFT INTO GOLDEN HIGHWAY, AND TURN RIGHT INTO EVATON. COLLECT HAWKERS FROM THE FOLLOWING ADDRESS – 293 AVENDAL RD, 276 BATES ROAD, 293 WEST ROAD, 380 AVONDAL ROAD, 277 AVONDAL RD BACK THE SAME ROUTE
- 7.1.1.1 WESTONARIA MAIN TAXI RANK (FORGES STREET) (Origin), RANDFONTEIN STATION MAIN TAXI RANK (Destination) - GPWRDMGWTS0501(1001GT1001G110050397)FROM WESTONARIA FORBES STREET MAIN TAXI RANK, LOAD, PROCEED INTO FORBES STREET, PROCEED INTO BOTHA STREET, PROCEED TO EDWARD STREET, PROCEED INTO R28, DROP-OFF AND LOAD NEXT TO SEGAETSHO ROAD, PROCEED TO NGQONYELA STREET, DROP -OFF AND PICK UP, PROCEED TO FOUR WAYS STOP, DROP OFF, PROCEED TO RANDFONTEIN MAIN REEF ROAD AND THEN TURN LEFT INTO TWEEDE STREET, TURN RIGHT INTO VILLAGE STREET, DROP OFF, PROCEED TO SUTHERLAND STREET, TURN RIGHT INTO RANDFONTEIN STATION MAIN TAXI RANK, DROP OFF AND LOAD. RETURN THE SAME ROUTE
- 7.1.1.1 BEKKERSDAL MAIN TAXI RANK KHOMO-EA-HLABA (Origin), RANDFONTEIN STATION MAIN TAXI RANK (Destination) - GPWRDMGWTS0525(1000141001G110050398)FROM KHOMO-EA-HLABA STREET, LOAD, TURN RIGHT INTO R28 TO RANDFONTEIN, PROCEED TO PELZVALLEY ROAD, DROP OFF AND PICK UP ALONG THE ROAD, PROCEED TO SEGAETSHO ROAD, DROP OFF AND PICK UP, PROCEED TO NGQONYELA STREET, DROP OFF AND PICK UP, PROCEED TO FOUR WAY STOP, DROP OFF, PROCEED TO RANDFONTEIN MAIN REEF ROAD, TURN LEFT INTO TWEEDE STREET, AND TURN RIGHT INTO VILLAGE STREET, DROP OFF, PROCEED TO SUTHERLAND STREET, TURN LEFT AND ENTER RANDFONTEIN STATION MAIN TAXI RANK, DROP OFF AND LOAD AND RETURN SAME ROUTE.
- 7.1.1.1 WESTONARIA MAIN TAXI RANK (DAVIES STREET) (Origin), LEEUDOORN MINE TAXI RANK (Destination) -GPWRDMGWTS0512(1000VO1001GY00050399)FROM WESTONARIA DAVIES STREET MAIN RANK, LOAD, TURN LEFT INTO PRESIDENT STEIN STREET, PROCEED AND TURN RIGHT INTO VAN BIEBEEK STREET, TURN RIGHT INTO JAN BLIGNAUT ROAD, PROCEED AND JOIN N12 LEADING TO POTCEFSTROOM, THEN TURN LEFT INTO A PRIVATE ROAD, DROP OFF AND LOAD, PROCEED PASS GLENHARVIE, THEN TURN RIGHT INTO A PRIVATE ROAD LEADING TO LEEUDORN MINE TAXI RANK, DROP OFF AND LOAD AND RETURN THE SAME ROUTE
- 7.1.1.2 WESTONARIA MAIN TAXI RANK (DAVIES STREET) (Origin), POORTJIE MAIN TAXI RANK (Destination) -GPWRDMGWTS0515(1000VO1001H000050400)FROM WESTONARIA DAVIES STREET RANK, LOAD, PROCEED INTO PRESIDENT STREET, PROCEED INTO NEPTUNUS STREET, THEN TURN RIGHT INTO R28, PROCEED PASS FOUR WAY STOP, ALONG R28 DROP OFF, PROCEED TO ENGEN GARAGE DROP OFF AND PICK UP, PROCEED TO JACHFONTEIN, DROP OFF AND PICK UP, PROCEED AND TURN LEFT INTO A ROAD LEADING TO POORTJIE MAIN RANK, DROP OFF AND LOAD AND RETURN THE SAME ROUTE
- 7.1.1.2 BEKKERSDAL MAIN TAXI RANK KHOMO-EA-HLABA (Origin), WESTERN AREAS MINE MAIN TAXI RANK (Destination) - GPWRDMGWTS0538(1000VO1001GV00050401)FROM BEKKERSDAL MAIN TAXI RANK, LOAD, TURN LEFT INTO KHOMO-EA-HLABA STREET, TURN LEFT INTO R28, PROCEED PAST SIMUNYE SETTLEMENT, TURN LEFT INTO N12, THEN TURN RIGHT INTO PRIVATE ROAD LEADING TO WESTERN AREAS MINE TAXI RANK, DROP OFF AND LOAD. AND RETURN THE SAME ROUTE
- 7.1.1.2 WESTONARIA MAIN TAXI RANK (DAVIES STREET) (Origin), ELISBURG MINE TAXI RANK (Destination) -GPWRDMGWTS0509(1000VO1001GW00050402)FROM WESTONARIA DAVIES STREET RANK, LOAD, PROCEED INTO PRESIDENT STREET, PROCEED INTO VAN RIEBEECK STREET, PROCEED INTO NEPTUNUS STREET, THEN TURN RIGHT INTO R28, PROCEED PASS FOUR WAY STOP, DROP OFF AND PICK UP ALONG R28, PROCEED INTO R28 ROAD LEADING TO VEREENIGING, THEN TURN RIGHT INTO A PRIVATE ROAD PASSING HILLSHAVEN, DROP OFF AND PICK UP, THEN PROCEED INTO D1520 ROAD, TURN LEFT INTO A PRIVATE ROAD LEADING TO ELISBURG MINE TAXI RANK. DROP OFF AND LOAD AND RETURN THE SAME ROUTE.
- 7.1.1.2 WESTONARIA MAIN TAXI RANK (DAVIES STREET) (Origin), LENASIA & BARA STATION MAIN TAXI RANK (TRADE ROUTE MALL) (Destination) GPWRDMGWTS0522(1000VO1001H300050403)FROM WESTONARIA DAVIES

STREET RANK, LOAD, PROCEED INTO PRESIDENT STREET, PROCEED INTO VAN RIEBEECK STREET, PROCEED INTO NEPUTUNUS STREET, TURN RIGHT INTO R28, THEN LEFT INTO N12, PROCEED TO ZUURBEKOM GARAGE, DROP OFF AND LOAD, PROCEED INTO R558, LEADING TO LENASIA, PROCEED OVER THE RAILWAY CROSSING, PROCEED TO TRADE ROUTE MALL MAIN RANK, DROP OFF BACK, RETURN BACK TO N12 LEADING TO JOHANNESBURG, THEN TURN LEFT INTO OLD POTCHEFSTROOM ROAD, PROCEED TO PROTEA GARDEN MALL, DROP OFF, PROCEED TO MOROKA POLICE STATION, DROP OFF ALONG THE ROAD, PROCEED TO BARAGWANATH TAXI RANK, DROP OFF AND LOAD.

AND RETURN THE SAME ROUTE

- 7.1.1.2 WESTONARIA MAIN TAXI RANK (DAVIES STREET) (Origin), KLOOF MINE TAXI RANK (Destination) -GPWRDMGWTS0510(1000VO1001GX00050404)FROM WESTONARIA DAVIES STREET TAXI RANK, LOAD, TURN LEFT INTO PRESIDENT STYN STREET, TURN RIGHT INTO VAN RIEBEECK STREET, TURN RIGHT INTO JAN BLIGNAUT STREET, THEN TURN RIGHT INTO N12 LEADING TO POTCHEFSTROOM, THEN TURN LEFT INTO A PRIVATE ROAD, DROP OFF AND PICK UP, TURN LEFT INTO BURNSKLOOF DRIVE, DROP OFF NEXT TO TOTAL GARAGE, PROCEED AND TURN LEFT INTO WATERKLOOF STREET, PROCEED PASS FOURWAY STOP, TURN RIGHT INTO BLOMSKLOOF DRIVE, PROCEED AND DROP OFF AND PICK UP AT SPAR, PROCEED AND TURN RIGHT INTO DE VILLIERSKLOOF STREET, DROP OFF, PROCEED AND TURN LEFT INTO PROTEA AVENUE, DROP OFF, TURN BACK AT PINE STREET AND RETURN ALONG PROTEA AVENUE, TURN LEFT INTO GLENHARVIE ROAD, PROCEED PASS KLOOF MINE MAIN OFFICES, PROCEED AND TURN LEFT NO THE KLOOF OLD POST OFFICES, PROCEED AND TURN RIGHT INTO THE MINE MAIN GATE, PROCEED INTO THE MINE TAXI RANK, DROP OFF AND LOAD.RETURN THE SAME ROUTE
- 7.1.1.2 WESTONARIA MAIN TAXI RANK (EDWARD STREET) (Origin), COOKE 3 MINE TAXI RANK (Destination) -GPWRDMGWTS0527(1001GU1001HB10050405)FROM WESTONARIA EDWARD STREET MAIN TAXI RANK, LOAD, TURN RIGHT FORBES STREET, PROCEED AND TURN LEFT INTO VAN REEBIEK STREET, TURN LEFT INTO NEPTUNUS STREET, TURN RIGHT INTO R28, TURN LEFT INTO N12, PROCEED PASS SIMUNYE EXT 4, TURN LEFT INTO COOK SECTION PRIVATE RD, PROCEED ACROSS RAILWAY LINE, PROCEED AND ENTER COOK 3 MINE TAXI RANK, DROP OFF AND LOAD. RETURN THE SAME ROUTE
- 7.1.1.2 WESTONARIA MAIN TAXI RANK (DAVIES STREET) (Origin), VENTERSPOST AND TOWNSHIP PICK UP POINT NEXT TO POST OFFICE (Destination) - GPWRDMGWTS0520(1001GU1001H100050406)FROM WESTONARIA FORBES RANK, LOAD, TURN LEFT INTO FORBES STREET, THEN LEFT INTO CONDRINGTON STREET, THEN RIGHT OVER THE RAILWAY CROSSING, PROCEED AND TURN LEFT INTO VANDERBIJL STREET, PROCEED STRAIGHT TO VENTERPOST MINE, DROP OFF AND LOAD, THEN PROCEED TO VENTERPOST TOWNSHIP, DROP OFF AND LOAD. AND RETURN THE SAME ROUTE.
- 7.1.1.2 WESTONARIA MAIN TAXI RANK (DAVIES STREET) (Origin), RANDFONTEIN STATION MAIN TAXI RANK (Destination) - GPWRDMGWTS0526(1001GT1001G110050407)FROM FORBES STREET TAXI RANK, LOAD, PROCEED INTO FORBES STREET, PROCEED INTO BOTHA STREET, PROCEED UP TO EDWARDS STREET, TURN RIGHT INTO R28, PROCEED TO PEZVALLEY ROAD, DROP OFF, PROCEED TO SEGAETSHO ROAD DROP OFF, PROCEED TO NGQONYELA STREET, DROP OFF, PROCEED TO FOUR-WAY STOP, DROP OFF, PROCEED TO MAIN REEF ROAD IN RANDFONTEIN, TURN LEFT INTO TWEEDE STREET, TURN RIGHT INTO VILLAGE STREET, DROP OFF, PROCEED TO SUTHERLAND STREET, TURN LEFT INTO RANDFONTEIN STATION TAXI RANK, DROP OFF AND LOAD AND RETURN THE SAME ROUTE.
- 7.1.1.2 BEKKERSDAL MAIN TAXI RANK KHOMO-EA-HLABA (Origin), LEEUDOORN MINE TAXI RANK (Destination) -GPWRDMGWTS0511(1001H51001GY00051613)FROM BEKKERSDAL MAIN TAXI RANK, LOAD, TURN RIGHT INTO KHOMO-EA-HLABA STREET, PROCEED TO R28 ROAD, TURN LEFT INTO R28, THEN TURN RIGHT INTO N12, LEADING TO POTCHEFSTROOM, THEN TURN LEFT INTO A PRIVATE ROAD, DROP OFF AND LOAD, PROCEED PASS GLENHARVIE, THEN TURN RIGHT INTO A PRIVATE ROAD LEADING TO LEEUDORN MINE TAXI RANK DROP OFF AND LOAD AND RETURN THE SAME ROUTE.
- 7.1.1.2 WESTONARIA MAIN TAXI RANK (DAVIES STREET) (Origin), LIBANON MINE TAXI RANK (Destination) -GPWRDMGWTS0514(1000VO1001GZ00051614)FROM WESTONARIA DAVIES STREET TAXI RANK, LOAD, TURN LEFT INTO PRESIDENT STYN STREET, TURN RIGHT INTO BOTHA STREET WHICH JOINS BRIDGES STREET, THEN PROCEED STRAIGHT TO LIBANON MINE TAXI RANK. DROP OFF AND LOAD. AND RETURN THE SAME ROUTE
- 7.1.1.3 WESTONARIA MAIN TAXI RANK (DAVIES STREET) (Origin), CARLETONVILLE MAIN TAXI RANK (Destination) -GPWRDMGWTS0528(1000VO10000M10051617)FROM DAVIES STREET TAXI RANK, LOAD, PROCEED INTO ALLEN STREET, TURN RIGHT INTO BOTHA STREET, TURN LEFT INTO LIBANON GOLD MINE PRIVATE ROAD, THEN TURN RIGHT INTO N12 (JOHANNESBURG-POTCHEFSTROOM ROAD), THEN TURN RIGHT INTO R501, PROCEED PASS COROBRICK, DROP OFF, PROCEED TO EAST-DRIEFONTEIN ROAD, DROP OFF, PROCEED TO

WEST-DRIEFONTEIN ROAD, DROP OFF, PROCEED TO FOUR WAY STOP, TURN INTO AGNEW STREET, PROCEED OVER RAILWAY LINE INTO AGATE STREET, PROCEED PASS ANNAN ROAD, THEN TURN INTO ONYX AVENUE, THEN TURN LEFT INTO CARLETONVILLE TAXI RANK, DROP OFF AND LOAD. AND BACK SAME ROUTE.

- 7.1.1.3 BEKKERSDAL MAIN TAXI RANK KHOMO-EA-HLABA (Origin), LIBANON MINE TAXI RANK (Destination) -GPWRDMGWTS0513(1001H51001GZ00050376)FROM BEKEKRSDAL MAIN RANK, LOAD, TURN LEFT INTO KHOMO-EA-HLABA STREET, PROCEED TO R28 ROAD,TURN LEFT INTO R28, TURN RIGHT INTO VANDERBIJL STREET, TURN LEFT AND PROCEED OVER THE RAIL-WAY CROSSING,THEN TURN RIGHT AND LEFT THEN PROCEED STRAIGHT AND TURN RIGHT INTO BRIDGES STREET, PROCEED STRAIGHT TO LIBANON MINE TAXI RANK, DROP OFF AND LOAD RETURN USING SAME ROUTE BACK TO BEKKERSDAL
- 7.1.1.3 BEKKERSDAL MAIN TAXI RANK KHOMO-EA-HLABA (Origin), POORTJIE MAIN TAXI RANK (Destination) -GWRDMGWTS0539(1001H51001H000050377)FROM BEKKERSDAL KHOMO-EA-HLABA TAXI RANK, LOAD, TURN LEFT INTO KHOMO-EA-HLABA STREET, PROCEED AND TURN LEFT INTO R28, PROCEED PASS FOURWAY STOP (JHB-POTCH), PROCEED ON R28 AND ENTER POORTJIE MAIN TAXI RANK, DROP OFF AND LOAD AND BACK USING SAME ROUTE TO BEKKERSDAL VIA WESTONARIA
- 7.1.1.3 BEKKERSDAL MAIN TAXI RANK KHOMO-EA-HLABA (Origin), KLOOF MINE TAXI RANK (Destination) -GPWRDMGWTS0519(1001H51001GX00050378)FROM BEKKERSDAL MAIN RANK INTO KHOMO-EA-HLABA STREET, LOAD, TURN LEFT INTO R28, PROCEED PAST SIMUNYE SETTLEMENT INTO FOURWAY STOP, THEN TURN RIGHT INTO N12, PROCEED TILL PROTEA, DROP OFF AND LOAD ALONG THE ROAD, PROCEED TILL LIBANON PRIVATE ROAD, DROP OFF AND PICK UP ALONG THE ROAD, PROCEED AND TURN LEFT INTO GLENHARVIE PRIVATE ROAD, PROCEED AND TURN LEFT INTO BARNSKLOOF DRIVE, DROP OFF AND PICK UP NEXT TO TOTAL GARAGE, PROCEED AND DROP OFF ALONG THE ROAD TILL STOP SIGN, THEN TURN LEFT INTO WATERSKLOOF STREET, PROCEED PASSING FOUR-WAY STOP, TURN RIGHT INTO BLOMSKLOOF STREET, DROP OFF AND PICK UP AT SPAR, PROCEED AND TURN RIGHT INTO DEVILLIERS KLOOF STREET, DROP OFF AND PICK UP TILL T-JUNCTION, TURN LEFT INTO PROTEA STREET, PROCEED AND DROP OFF/PICK UP TILL PINE STREET AND RETURN THE SAME ROUTE, TURN LEFT INTO GLENHARVIE/KLOOF PRIVATE ROAD, PROCEED PASS KLOOF MINE OFFICES, DROP OFF AND PICK UP ALONG THE ROAD, PROCEED TO THREE WAY STOP AND TURN LEFT INTO KLOOF MINE TAXI RANK, DROP OFF AND LOAD AND BACK THE SAME ROUTE.
- 7.1.1.3 BEKKERSDAL MAIN TAXI RANK KHOMO-EA-HLABA (Origin), ELISBURG MINE TAXI RANK (Destination) -GPWRDMGWTS0518(1000141001GW00050379)FROM BEKKERSDAL MAIN RANK INTO KHOMO-EA-HLABA STREET, LOAD; PROCEED TO R28 ROAD, TURN LEFT INTO R28, THEN PROCEED STRAIGHT AND CROSS THE FOUR WAY STOP, DROP OFF AND PICK UP, THEN TURN RIGHT INTO A ROAD WHICH PASSES HILLSHAVEN, THEN TURN LEFT INTO A ROAD LEADING TOWARD THE MINE AND TURN LEFT INTO A PRIVATE MINE ROAD LEADING TO ELISBURG MINE RANK AND RETURN THE SAME ROUTE

1) AOGPGP0110103 2) M LOQO 6006066206088 9	3) 2994 DLAMINI STR, BEKKERSDAL, WESTONARIA, 1779 GREATER WESTONARIA TRANSPORT SERVICES
4) not available New OL	5) 1 x 13 (Seating)
6)	Gazette Number: WR30 (18 Apr 2012)

- 7.1.) Proposed List of Routes
- 7.1.1.) Minibus taxi-type service
- 7.1.1.1. BEKKERSDAL MAIN TAXI RANK KHOMO-EA-HLABA (Origin), ELISBURG MINE TAXI RANK (Destination) -GPWRDMGWTS0518(1000141001GW00050379)FROM BEKKERSDAL MAIN RANK INTO KHOMO-EA-HLABA STREET, LOAD; PROCEED TO R28 ROAD, TURN LEFT INTO R28, THEN PROCEED STRAIGHT AND CROSS THE FOUR WAY STOP, DROP OFF AND PICK UP, THEN TURN RIGHT INTO A ROAD WHICH PASSES HILLSHAVEN, THEN TURN LEFT INTO A ROAD LEADING TOWARD THE MINE AND TURN LEFT INTO A PRIVATE MINE ROAD LEADING TO ELISBURG MINE RANK AND RETURN THE SAME ROUTE
- 7.1.1.2. BEKKERSDAL MAIN TAXI RANK KHOMO-EA-HLABA (Origin), KLOOF MINE TAXI RANK (Destination) -GPWRDMGWTS0519(1001H51001GX00050378)FROM BEKKERSDAL MAIN RANK INTO KHOMO-EA-HLABA STREET, LOAD, TURN LEFT INTO R28, PROCEED PAST SIMUNYE SETTLEMENT INTO FOURWAY STOP, THEN

TURN RIGHT INTO N12, PROCEED TILL PROTEA, DROP OFF AND LOAD ALONG THE ROAD, PROCEED TILL LIBANON PRIVATE ROAD, DROP OFF AND PICK UP ALONG THE ROAD, PROCEED AND TURN LEFT INTO GLENHARVIE PRIVATE ROAD, PROCEED AND TURN LEFT INTO BARNSKLOOF DRIVE, DROP OFF AND PICK UP NEXT TO TOTAL GARAGE, PROCEED AND DROP OFF ALONG THE ROAD TILL STOP SIGN, THEN TURN LEFT INTO WATERSKLOOF STREET, PROCEED PASSING FOUR-WAY STOP, TURN RIGHT INTO BLOMSKLOOF STREET, DROP OFF AND PICK UP AT SPAR, PROCEED AND TURN RIGHT INTO DEVILLIERS KLOOF STREET, DROP OFF AND PICK UP TILL T-JUNCTION, TURN LEFT INTO PROTEA STREET, PROCEED AND DROP OFF/PICK UP TILL PINE STREET AND RETURN THE SAME ROUTE, TURN LEFT INTO GLENHARVIE/KLOOF PRIVATE ROAD, PROCEED PASS KLOOF MINE OFFICES, DROP OFF AND PICK UP ALONG THE ROAD, PROCEED TO THREE WAY STOP AND TURN LEFT INTO KLOOF MINE TAXI RANK, DROP OFF AND LOAD AND BACK THE SAME ROUTE.

- 7.1.1.3. BEKKERSDAL MAIN TAXI RANK KHOMO-EA-HLABA (Origin), LIBANON MINE TAXI RANK (Destination) -GPWRDMGWTS0513(1001H51001GZ00050376)FROM BEKEKRSDAL MAIN RANK, LOAD, TURN LEFT INTO KHOMO-EA-HLABA STREET, PROCEED TO R28 ROAD,TURN LEFT INTO R28, TURN RIGHT INTO VANDERBIJL STREET, TURN LEFT AND PROCEED OVER THE RAIL-WAY CROSSING,THEN TURN RIGHT AND LEFT THEN PROCEED STRAIGHT AND TURN RIGHT INTO BRIDGES STREET, PROCEED STRAIGHT TO LIBANON MINE TAXI RANK, DROP OFF AND LOAD RETURN USING SAME ROUTE BACK TO BEKKERSDAL
- 7.1.1.4. BEKKERSDAL MAIN TAXI RANK KHOMO-EA-HLABA (Origin), POORTJIE MAIN TAXI RANK (Destination) -GWRDMGWTS0539(1001H51001H000050377)FROM BEKKERSDAL KHOMO-EA-HLABA TAXI RANK, LOAD, TURN LEFT INTO KHOMO-EA-HLABA STREET, PROCEED AND TURN LEFT INTO R28, PROCEED PASS FOURWAY STOP (JHB-POTCH), PROCEED ON R28 AND ENTER POORTJIE MAIN TAXI RANK, DROP OFF AND LOAD AND BACK USING SAME ROUTE TO BEKKERSDAL VIA WESTONARIA
- 7.1.1.5. WESTONARIA MAIN TAXI RANK (DAVIES STREET) (Origin), LIBANON MINE TAXI RANK (Destination) -GPWRDMGWTS0514(1000VO1001GZ00051614)FROM WESTONARIA DAVIES STREET TAXI RANK, LOAD, TURN LEFT INTO PRESIDENT STYN STREET, TURN RIGHT INTO BOTHA STREET WHICH JOINS BRIDGES STREET, THEN PROCEED STRAIGHT TO LIBANON MINE TAXI RANK. DROP OFF AND LOAD. AND RETURN THE SAME ROUTE
- 7.1.1.6. WESTONARIA MAIN TAXI RANK (DAVIES STREET) (Origin), CARLETONVILLE MAIN TAXI RANK (Destination) -GPWRDMGWTS0528(1000VO10000M10051617)FROM DAVIES STREET TAXI RANK, LOAD, PROCEED INTO ALLEN STREET, TURN RIGHT INTO BOTHA STREET, TURN LEFT INTO LIBANON GOLD MINE PRIVATE ROAD, THEN TURN RIGHT INTO N12 (JOHANNESBURG-POTCHEFSTROOM ROAD), THEN TURN RIGHT INTO R501, PROCEED PASS COROBRICK, DROP OFF, PROCEED TO EAST-DRIEFONTEIN ROAD, DROP OFF, PROCEED TO WEST-DRIEFONTEIN ROAD, DROP OFF, PROCEED TO FOUR WAY STOP, TURN INTO AGNEW STREET, PROCEED OVER RAILWAY LINE INTO AGATE STREET,PROCEED PASS ANNAN ROAD, THEN TURN INTO ONYX AVENUE, THEN TURN LEFT INTO CARLETONVILLE TAXI RANK, DROP OFF AND LOAD. AND BACK SAME ROUTE.
- 7.1.1.7. WESTONARIA MAIN TAXI RANK (DAVIES STREET) (Origin), RANDFONTEIN STATION MAIN TAXI RANK (Destination) - GPWRDMGWTS0526(1001GT1001G110050407)FROM FORBES STREET TAXI RANK, LOAD, PROCEED INTO FORBES STREET, PROCEED INTO BOTHA STREET, PROCEED UP TO EDWARDS STREET, TURN RIGHT INTO R28, PROCEED TO PEZVALLEY ROAD, DROP OFF, PROCEED TO SEGAETSHO ROAD DROP OFF, PROCEED TO NGQONYELA STREET, DROP OFF, PROCEED TO FOUR-WAY STOP, DROP OFF, PROCEED TO MAIN REEF ROAD IN RANDFONTEIN, TURN LEFT INTO TWEEDE STREET, TURN RIGHT INTO VILLAGE STREET, DROP OFF, PROCEED TO SUTHERLAND STREET, TURN LEFT INTO RANDFONTEIN STATION TAXI RANK, DROP OFF AND LOAD AND RETURN THE SAME ROUTE.
- 7.1.1.8. BEKKERSDAL MAIN TAXI RANK KHOMO-EA-HLABA (Origin), LEEUDOORN MINE TAXI RANK (Destination) -GPWRDMGWTS0511(1001H51001GY00051613)FROM BEKKERSDAL MAIN TAXI RANK, LOAD, TURN RIGHT INTO KHOMO-EA-HLABA STREET, PROCEED TO R28 ROAD, TURN LEFT INTO R28, THEN TURN RIGHT INTO N12, LEADING TO POTCHEFSTROOM, THEN TURN LEFT INTO A PRIVATE ROAD, DROP OFF AND LOAD, PROCEED PASS GLENHARVIE, THEN TURN RIGHT INTO A PRIVATE ROAD LEADING TO LEEUDORN MINE TAXI RANK DROP OFF AND LOAD AND RETURN THE SAME ROUTE.
- 7.1.1.9. WESTONARIA MAIN TAXI RANK (EDWARD STREET) (Origin), COOKE 3 MINE TAXI RANK (Destination) -GPWRDMGWTS0527(1001GU1001HB10050405)FROM WESTONARIA EDWARD STREET MAIN TAXI RANK, LOAD, TURN RIGHT FORBES STREET, PROCEED AND TURN LEFT INTO VAN REEBIEK STREET, TURN LEFT INTO NEPTUNUS STREET, TURN RIGHT INTO R28, TURN LEFT INTO N12, PROCEED PASS SIMUNYE EXT 4, TURN LEFT INTO COOK SECTION PRIVATE RD, PROCEED ACROSS RAILWAY LINE, PROCEED AND ENTER COOK 3 MINE TAXI RANK, DROP OFF AND LOAD. RETURN THE SAME ROUTE

- 7.1.1.1 WESTONARIA MAIN TAXI RANK (DAVIES STREET) (Origin), VENTERSPOST AND TOWNSHIP PICK UP POINT NEXT TO POST OFFICE (Destination) - GPWRDMGWTS0520(1001GU1001H100050406)FROM WESTONARIA FORBES RANK, LOAD, TURN LEFT INTO FORBES STREET, THEN LEFT INTO CONDRINGTON STREET, THEN RIGHT OVER THE RAILWAY CROSSING, PROCEED AND TURN LEFT INTO VANDERBIJL STREET, PROCEED STRAIGHT TO VENTERPOST MINE, DROP OFF AND LOAD, THEN PROCEED TO VENTERPOST TOWNSHIP, DROP OFF AND LOAD. AND RETURN THE SAME ROUTE.
- 7.1.1.1 WESTONARIA MAIN TAXI RANK (DAVIES STREET) (Origin), LENASIA & BARA STATION MAIN TAXI RANK (TRADE ROUTE MALL) (Destination) - GPWRDMGWTS0522(1000VO1001H300050403)FROM WESTONARIA DAVIES STREET RANK, LOAD, PROCEED INTO PRESIDENT STREET, PROCEED INTO VAN RIEBEECK STREET, PROCEED INTO NEPUTUNUS STREET, TURN RIGHT INTO R28, THEN LEFT INTO N12, PROCEED TO ZUURBEKOM GARAGE, DROP OFF AND LOAD, PROCEED INTO R558, LEADING TO LENASIA, PROCEED OVER THE RAILWAY CROSSING, PROCEED TO TRADE ROUTE MALL MAIN RANK, DROP OFF BACK, RETURN BACK TO N12 LEADING TO JOHANNESBURG, THEN TURN LEFT INTO OLD POTCHEFSTROOM ROAD, PROCEED TO PROTEA GARDEN MALL, DROP OFF, PROCEED TO MOROKA POLICE STATION, DROP OFF ALONG THE ROAD, PROCEED TO PIMVILLE, DROP OFF ALONG THE ROAD , PROCEED TO BARAGWANATH TAXI RANK, DROP OFF AND LOAD.

AND RETURN THE SAME ROUTE

- 7.1.1.1 WESTONARIA MAIN TAXI RANK (DAVIES STREET) (Origin), KLOOF MINE TAXI RANK (Destination) -GPWRDMGWTS0510(1000VO1001GX00050404)FROM WESTONARIA DAVIES STREET TAXI RANK, LOAD, TURN LEFT INTO PRESIDENT STYN STREET, TURN RIGHT INTO VAN RIEBEECK STREET, TURN RIGHT INTO JAN BLIGNAUT STREET, THEN TURN RIGHT INTO N12 LEADING TO POTCHEFSTROOM, THEN TURN LEFT INTO A PRIVATE ROAD, DROP OFF AND PICK UP, TURN LEFT INTO BURNSKLOOF DRIVE, DROP OFF NEXT TO TOTAL GARAGE, PROCEED AND TURN LEFT INTO WATERKLOOF STREET, PROCEED PASS FOURWAY STOP, TURN RIGHT INTO BLOMSKLOOF DRIVE, PROCEED AND DROP OFF, AND PICK UP AT SPAR, PROCEED AND TURN RIGHT INTO DE VILLIERSKLOOF STREET, DROP OFF, PROCEED AND TURN LEFT INTO PROTEA AVENUE, DROP OFF, TURN BACK AT PINE STREET AND RETURN ALONG PROTEA AVENUE, TURN LEFT INTO GLENHARVIE ROAD, PROCEED PASS KLOOF MINE MAIN OFFICES, PROCEED AND TURN LEFT NEXT TO THE KLOOF OLD POST OFFICES, PROCEED AND TURN RIGHT INTO THE MINE MAIN GATE, PROCEED INTO THE MINE TAXI RANK, DROP OFF AND LOAD.RETURN THE SAME ROUTE
- 7.1.1.1 BEKKERSDAL MAIN TAXI RANK KHOMO-EA-HLABA (Origin), WESTERN AREAS MINE MAIN TAXI RANK (Destination) - GPWRDMGWTS0538(1000VO1001GV00050401)FROM BEKKERSDAL MAIN TAXI RANK, LOAD, TURN LEFT INTO KHOMO-EA-HLABA STREET, TURN LEFT INTO R28, PROCEED PAST SIMUNYE SETTLEMENT, TURN LEFT INTO N12, THEN TURN RIGHT INTO PRIVATE ROAD LEADING TO WESTERN AREAS MINE TAXI RANK, DROP OFF AND LOAD. AND RETURN THE SAME ROUTE
- 7.1.1.1 WESTONARIA MAIN TAXI RANK (DAVIES STREET) (Origin), ELISBURG MINE TAXI RANK (Destination) -GPWRDMGWTS0509(1000VO1001GW00050402)FROM WESTONARIA DAVIES STREET RANK, LOAD, PROCEED INTO PRESIDENT STREET, PROCEED INTO VAN RIEBEECK STREET, PROCEED INTO NEPTUNUS STREET, THEN TURN RIGHT INTO R28, PROCEED PASS FOUR WAY STOP, DROP OFF AND PICK UP ALONG R28, PROCEED INTO R28 ROAD LEADING TO VEREENIGING, THEN TURN RIGHT INTO A PRIVATE ROAD PASSING HILLSHAVEN, DROP OFF AND PICK UP, THEN PROCEED INTO D1520 ROAD, TURN LEFT INTO A PRIVATE ROAD LEADING TO ELISBURG MINE TAXI RANK. DROP OFF AND LOAD AND RETURN THE SAME ROUTE.
- 7.1.1.1 WESTONARIA MAIN TAXI RANK (DAVIES STREET) (Origin), LEEUDOORN MINE TAXI RANK (Destination) -GPWRDMGWTS0512(1000VO1001GY00050399)FROM WESTONARIA DAVIES STREET MAIN RANK, LOAD, TURN LEFT INTO PRESIDENT STEIN STREET, PROCEED AND TURN RIGHT INTO VAN BIEBEEK STREET, TURN RIGHT INTO JAN BLIGNAUT ROAD, PROCEED AND JOIN N12 LEADING TO POTCEFSTROOM, THEN TURN LEFT INTO A PRIVATE ROAD, DROP OFF AND LOAD, PROCEED PASS GLENHARVIE, THEN TURN RIGHT INTO A PRIVATE ROAD LEADING TO LEEUDORN MINE TAXI RANK, DROP OFF AND LOAD AND RETURN THE SAME ROUTE
- 7.1.1.1 WESTONARIA MAIN TAXI RANK (DAVIES STREET) (Origin), POORTJIE MAIN TAXI RANK (Destination) -GPWRDMGWTS0515(1000VO1001H000050400)FROM WESTONARIA DAVIES STREET RANK, LOAD, PROCEED INTO PRESIDENT STREET, PROCEED INTO NEPTUNUS STREET, THEN TURN RIGHT INTO R28, PROCEED PASS FOUR WAY STOP, ALONG R28 DROP OFF, PROCEED TO ENGEN GARAGE DROP OFF AND PICK UP, PROCEED TO JACHFONTEIN, DROP OFF AND PICK UP, PROCEED AND TURN LEFT INTO A ROAD LEADING TO POORTJIE MAIN RANK, DROP OFF AND LOAD AND RETURN THE SAME ROUTE

7.1.1.1 WESTONARIA MAIN TAXI RANK (FORGES STREET) (Origin), RANDFONTEIN STATION MAIN TAXI RANK (Destination) - GPWRDMGWTS0501(1001GT1001G110050397)FROM WESTONARIA FORBES STREET MAIN TAXI RANK, LOAD, PROCEED INTO FORBES STREET, PROCEED INTO BOTHA STREET, PROCEED TO EDWARD STREET, PROCEED INTO R28, DROP-OFF AND LOAD NEXT TO SEGAETSHO ROAD, PROCEED TO NGQONYELA STREET, DROP -OFF AND PICK UP, PROCEED TO FOUR WAYS STOP, DROP OFF, PROCEED TO RANDFONTEIN MAIN REEF ROAD AND THEN TURN LEFT INTO TWEEDE STREET, TURN RIGHT INTO VILLAGE STREET, DROP OFF, PROCEED TO SUTHERLAND STREET, TURN RIGHT INTO RANDFONTEIN STATION MAIN TAXI RANK, DROP OFF AND LOAD. RETURN THE SAME ROUTE

7.1.1.1 BEKKERSDAL MAIN TAXI RANK KHOMO-EA-HLABA (Origin), RANDFONTEIN STATION MAIN TAXI RANK (Destination) - GPWRDMGWTS0525(1000141001G110050398)FROM KHOMO-EA-HLABA STREET, LOAD, TURN RIGHT INTO R28 TO RANDFONTEIN, PROCEED TO PELZVALLEY ROAD, DROP OFF AND PICK UP ALONG THE ROAD, PROCEED TO SEGAETSHO ROAD, DROP OFF AND PICK UP, PROCEED TO NGQONYELA STREET, DROP OFF AND PICK UP, PROCEED TO FOUR WAY STOP, DROP OFF, PROCEED TO RANDFONTEIN MAIN REEF ROAD, TURN LEFT INTO TWEEDE STREET, AND TURN RIGHT INTO VILLAGE STREET, DROP OFF, PROCEED TO SUTHERLAND STREET, TURN LEFT AND ENTER RANDFONTEIN STATION MAIN TAXI RANK, DROP OFF AND LOAD AND RETURN SAME ROUTE.

- 7.1.1.1 BEKKERSDAL MAIN TAXI RANK KHOMO-EA-HLABA (Origin), CARLETONVILLE MAIN TAXI RANK (Destination) -GPWRDMGWTS0529(10001410000M10050393)FROM BEKKERSDAL TAXI RANK ON KHOMO-EA-HLABA STREET, LOAD, TURN LEFT INTO R28, PROCEED PAST SIMUNYE SETTLEMENT UNTIL FOURWAY STOP (JOHANNESBURG-POTCHEFSTROOM). TURN RIGHT INTO N12 WEST, PROCEED AND TURN RIGHT INTO R501, PROCEED TO COROBRICK, DROP OFF, PROCEED TO EAST-DRIEFONTEIN ROAD, DROP OFF, PROCEED TO WEST-DRIEFONTEIN ROAD, DROP OFF, PROCEED TO FOURWAY STOP, TURN RIGHT INTO AGNEW ROAD, PROCEED OVER RAILWAY LINE INTO AGATE STREET, PROCEED PASS ANNAN ROAD, THEN TURN INTO ONXY AVENUE, AND THEN TURN LEFT INTO CARLETONVILLE TAXI RANK, DROP OFF AND LOAD AND BACK THE SAME ROUTE
- 7.1.1.2 BEKKERSDAL MAIN TAXI RANK KHOMO-EA-HLABA (Origin), JOHANNESBURG WANDERES MAIN RANK (Destination) - GPWRDMGWTS0524(1000141001H600050394)FROM BEKKERSDAL TAXI RANK, LOAD, PROCEED INTO KHOMO-EA-HLABA STREET, PROCEED PASS BEKKERSDAL WEST CLINIC UNTIL STOP SIGN, TURN RIGHT INTO R28. AT THE FOUR-WAY STOP, TURN LEFT INTO N12, PROCEED PASS ZUURBEKOM GARAGE, DROP OFF AND PICK UP, PROCEED TO LENZ N12 ROBOT, DROP OFF ALONG THE ROAD, PROCEED PASS THE SOWETO TURN-OFF, PROCEED ON N12, TURN LEFT INTO M2 EAST AND THEN TURN INTO RISSIK STREET. TURN RIGHT INTO BREE STREET AND THEN TURN LEFT INTO WANDERERS STREET, PROCEED AND ENTER WANDERES TAXI RANK. DROP OFF AND LOAD AND BACK THE SAME ROUTE.
- 7.1.1.2 BEKKERSDAL MAIN TAXI RANK KHOMO-EA-HLABA (Origin), MACHAENENG TAXI RANK (Destination) -GPWRDMGWTS0547(1000141001H800050395)FROM BEKKERSDAL TAXI RANK, LOAD, TURN LEFT INTO KHOMO-EA-HLABA STREET, PROCEED AND TURN LEFT INTO R28 TO VEREENIGING, PROCEED AND PASS THE JHB-POTCH FOUR-WAY STOP. PROCEED ON R28 AND TURN LEFT INTO GOLDEN HIGHWAY, AND TURN RIGHT INTO EVATON. COLLECT HAWKERS FROM THE FOLLOWING ADDRESS – 293 AVENDAL RD, 276 BATES ROAD, 293 WEST ROAD, 380 AVONDAL ROAD, 277 AVONDAL RD BACK THE SAME ROUTE
- 7.1.1.2 BEKKERSDAL MAIN TAXI RANK KHOMO-EA-HLABA (Origin), WESTONARIA MAIN TAXI RANK (EDWARD STREET) (Destination) - GPWRDMGWTS0505(1000141001GU00050392)FROM BEKKERSDAL MAIN TAXI RANK, LOAD, TURN RIGHT INTO KHOMO-EA-HLABA STREET, PROCEED AND TURN LEFT INTO R28, PROCEED AND TURN RIGHT INTO VAN DER BEIJL STREET. DROP OFF AND PICK UP, PROCEED TO GRINAKER, DROP OFF AND PICK UP, THEN TURN LEFT TO RAILWAY CROSSING, THEN TURN RIGHT INTO INDUSTRIAL AREA INTO DARFCALL STREET, PROCEED AND TURN LEFT INTO EDWARD AVENUE, PROCEED AND TURN RIGHT INTO THE WESTONARIA EDWARD STREET TAXI RANK. DROP OFF AND LOAD.

RETURN THE SAM EROUTE

ALTERNATIVELY: FROM R28, DROP OFF AT REAKAGA ROAD, PROCEED AND TURN BACK INTO EDWARD STREET, PROCEED ON EDWARD AND DROP OFF ALONG THE ROAD, PROCEED UNTIL YOU EBTER THE WESTONARION EDWARD STREET TAXI RANK

RETURN: TURN RIGHT INTO FORBES STREET, TURN LEFT INTO BOTHA STREET, TURN RIGHT INTO EDWARD STREET, AND PROCEED THROUGH THE SAME ROUTE TO BEKKERSDAL MAIN TAXI RANK.

7.1.1.2 BEKKERSDAL MAIN TAXI RANK KHOMO-EA-HLABA (Origin), WESTERN AREAS MINE MAIN TAXI RANK (Destination) - GPWRDMGWTS0517(1000141001GV00050391)FROM BEKKERSDAL MAIN RANK KHOMO-EA-HLABA STREET, LOAD,TURN LEFT INTO R28 PROCEED, PROCEED PAST SIMUNYE SETTLEMENT, PROCEED TO FOUR WAY STOP, DROP OFF AND LOAD THEN TURN LEFT INTO N12, THEN TURN RIGHT INTO A PRIVATE ROAD LEADING STRAIGHT TO WESTERN AREAS MINE TAXI RANK, DROP OFF AND LOAD AND RETURN THE SAME ROUTE

- 7.1.1.2 BEKKERSDAL MAIN TAXI RANK KHOMO-EA-HLABA (Origin), LENASIA & BARA MAIN TAXI RANK (STATRADE ROUTE MALL) (Destination) - GPWRDMGWTS0521(1000141001H200050390)FROM BEKKERSDAL MAIN RANK, RIGHT INTO KHOMO-EA-HLABA STREET, LOAD, THEN TURN LEFT INTO R28, THEN TURN LEFT INTO N12 LEADING TO JOHANNESBURG, THEN TURN RIGHT INTO R558 LEADING TO LENASIA, THEN TURN LEFT AND PROCEED OVER THE RAILWAY CROSSING, PROCEED TO MAIN RANK TRADE ROUTE MALL, DROP OFF, THEN BACK TO N12 LEADING TO JOHANNESBURG, THEN TURN LEFT INTO OLD POTCHEFSTROOM ROAD, STRAIGHT, PASS PROTEA GARDENS MALL, DROP OFF, PROCEED TO MOROKA POLICE STATION, DROP OFF ALONG THE ROAD, PROCEED TO PIMVILLE, DROP OFF, PROCEED TO BARAGWANATH TAXI RANK, DROP OFF AND LOAD AND RETURN THE SAME ROUTE.
- 7.1.1.2 BEKKERSDAL MAIN TAXI RANK KHOMO-EA-HLABA (Origin), LERATON HOSPITAL TAXI RANK (Destination) -GPWRDMGWTS0531(1000141001H910050388)FROM BEKKERSDAL MAIN RANK, LOAD, TURN LEFT INTO KHOMO-EA-HLABA STREET, TURN LEFT INTO PANYA-PANYA STREET, PROCEED TO THE NORTH WEST EXIT, TURN RIGHT INTO THE ROAD BETWEEN R28 & R558, THEN STRAIGHT AND TURN LEFT INTO R559. THEN STRAIGHT AND PASS A FOURWAY STOP, AND LEFT INTO LERATONG HOSPITAL MAIN TAXI RANK, DROP OFF AND LOAD.

AND RETURN SAME ROUTE

- 7.1.1.2 BEKKERSDAL MAIN TAXI RANK KHOMO-EA-HLABA (Origin), COOKE 1, 2,3 & DOORNKOP MINE TAXI RANK (Destination) - GPWRDMGWTS0530(1000141001HA10050389)FROM BEKKERSDAL MAIN RANK, LOAD, TURN LEFT INTO KHOMO-EA-HLABA STREET, TURN LEFT INTO PANYA-PANYA STREET, THEN PROCEED TOWARDS THE NORTH-WEST, EXIT INTO THE ROAD BETWEEN R28 & R559, THEN TURN RIGHT INTO COOKE 2 MINE RANK, DROP OFF AND LOAD, PROCEED TO COOKE 3 MINE RANK, DROP OFF AND LOAD,PROCEED TO COOKE 1 MINE RANK, DROP OFF AND LOAD,RETURN BACK TO R559, PROCEED AND TURN LEFT INTO R558, PROCEED AND RETURN THE SAME ROUTE TO BEKKERSDAL
- 7.1.1.2 BEKKERSDAL MAIN TAXI RANK KHOMO-EA-HLABA (Origin), ELISBURG MINE TAXI RANK (Destination) -GPWRDMGWTS0537(1000141001GW00050386)FROM BEKKERSDAL MAIN RANK, LOAD, TURN LEFT INTO KHOMO-EA-HLABA STREET, PROCEED AND TURN LEFT INTO R28,TURN RIGHT INTO N12, PROCEED STRAIGHT UNTIL TURNING RIGHT INTO ROAD PASSING HILLSHAVEN, TURN LEFT INTO ROAD LEADING TO ELISBURG MINE TAXI RANK, DROP OFF AND LOAD AND RETURN BACK TO BEKKERSDAL PASS WESTONARIA
- 7.1.1.2 BEKKERSDAL MAIN TAXI RANK KHOMO-EA-HLABA (Origin), VENTERSPOST AND TOWNSHIP PICK UP POINT NEXT TO POST OFFICE (Destination) - GPWRDMGWTS0532(1000141001H100050387)FROM BEKKERSDAL MAIN RANK, LOAD, TURN LEFT INTO KHOMO-EA-HLABA STREET, PROCEED STRAIGHT AND PASS THE R28, TURN RIGHT INTO A ROAD LEADING TO VENTERSPOST, PROCEED AND DROP OFF AT STOP SIGN, TURN RIGHT INTO VENTERSPOST PRIVATE ROAD, PROCEED AND ENTER VENTERSPOST TOWNSHIP TEMPORARY TAXI RANK NEXT TO POST OFFICE, DROP OFF AND LOAD. RETURN BACK THE SAME ROUTE
- 7.1.1.2 BEKKERSDAL MAIN TAXI RANK KHOMO-EA-HLABA (Origin), CARLETONVILLE MAIN TAXI RANK (Destination) -GPWRDMGWTS0535(10001410000M10050385)FROM BEKKERSDAL MAIN RANK, LOAD, TURN LEFT INTO KHOMO-EA-HLABA STREET, PROCEED AND TURN LEFT INTO R28, PROCEED TILL FOUR-WAY STOP (JHB-POTCH), TURN RIGHT INTO N12 WEST, PROCEED AND TURN RIGHT INTO R501, PROCEED UNTIL FOUR-WAY STOP, TURN RIGHT INTO ADNEW STREET, PROCEED OVER RAILWAY LINE INTO AGATE STREET, PROCEED ACROSS ANNAN ROAD, PROCEED INTO ONXY AVENUE, THEN TURN LEFT INTO CARLETONVILLE TAXI RANK, DROP OFF AND LOAD AND BACK THE SAME ROUTE
- 7.1.1.3 BEKKERSDAL MAIN TAXI RANK KHOMO-EA-HLABA (Origin), KLOOF MINE TAXI RANK (Destination) -GWRDMGWTS0536(1000141001GX00050384)FROM BEKKERSDAL MAIN RANK, LOAD, TURN LEFT INTO KHOMO-EA-HLABA STREET, PROCEED AND TURN LEFT INTO R28, TURN RIGHT INTO N12, THEN TURN LEFT INTO ROAD PASSING GLENHARVIE, THEN TURN LEFT INTO PRIVATE ROAD LEADING STRAIGHT TO KLOOF MINE TAXI RANK, DROP OFF AND LOAD AND RETURN BACK SAME ROUTE
- 7.1.1.3 BEKKERSDAL MAIN TAXI RANK KHOMO-EA-HLABA (Origin), LIBANON MINE TAXI RANK (Destination) -GPWRDMGWTS0534(1000141001GZ00050383)FROM BEKEKRSDAL MAIN RANK, LOAD, TURN LEFT INTO KHOMO-EA-HLABA STREET, PROCEED AND TURN LEFT INTO R28, TURN RIGHT INTO VANDERBIJL STREET, TURN LEFT AND PROCEED OVER RAILWAY LINE, TURN RIGHT INTO BRIDGES STREET, THEN PROCEED STRAIGHT TO LIBANON MINE TAXI RANK, DROP OFF AND LOAD

RETURN USING SAME ROUTE BACK TO BEKKERSDAL

- 7.1.1.3 BEKKERSDAL MAIN TAXI RANK KHOMO-EA-HLABA (Origin), LEEUDOORN MINE TAXI RANK (Destination) -GPWRDMGWTS0533(1000141001GY00050382)FROM BEKKERSDAL MAIN RANK, LOAD, TURN LEFT INTO KHOMO-EA-HLABA STREET, PROCEED AND TURN LEFT INTO R28, THEN TURN RIGHT INTO N12, TURN LEFT INTO PRIVATE ROAD PASSING GLENHARVIE, THEN TURN RIGHT INTO LEEUDORN MINE TAXI RANK, DROP OFF AND LOAD. AND RETURN SAME ROUTE
- 7.1.1.3 BEKKERSDAL MAIN TAXI RANK KHOMO-EA-HLABA (Origin), POORTJIE MAIN TAXI RANK (Destination) -GPWRDMGWTS0516(1000141001H000050380)FROM BEKKERSDAL MAIN RANK KHOMO-EA-HLABA STREET, LOAD, TURN LEFT INTO R28, PROCEED PAST SIMUNYE SETTLEMENT, PROCEED PASS FOUR WAY STOP, PROCEED ALONG R28 TO ENGEN GARAGE, DROP OFF AND PICK UP, THEN PROCEED STRAIGHT ALONG A ROAD LEADING TO VEREENIGING THEN TURN LEFT INTO A ROAD LEADING TO POORTJIE TAXI RANK, DROP OFF AND LOAD AND RETURN THE SAME ROUTE.
- 7.1.1.3 WESTONARIA MAIN TAXI RANK (DAVIES STREET) (Origin), WESTERN AREAS MINE MAIN TAXI RANK (Destination) - GPWRDMGWTS0508(1000141001GV00050381)FROM WESTONARIA DAVIES STREET RANK, LOAD, PROCEED INTO PRESIDENT STREET, PROCEED INTO VAN RIEBECK STREET, PROCEED INTO NEPTUNUS STREET, THEN TURN RIGHT INTO R28, PROCEED AND TURN LEFT INTO N12, THEN TURN RIGHT INTO A PRIVATE ROAD LEADING STRAIGHT TO WESTERN AREAS MINE TAXI RANK, DROP OFF AND LOAD AND RETURN THE SAME ROUTE.

1) AOGPGP0110104 2) M LOQO 6006066206088 2	3) 2994 DLAMINI STR, BEKKERSDAL, WESTONARIA, 1779 GREATER WESTONARIA TRANSPORT SERVICES
4) not available New OL6)	5) 1 x 12 (Seating) Gazette Number: WR30 (18 Apr 2012)

- 7.1.) Proposed List of Routes
- 7.1.1.) Minibus taxi-type service
- 7.1.1.1. BEKKERSDAL MAIN TAXI RANK KHOMO-EA-HLABA (Origin), POORTJIE MAIN TAXI RANK (Destination) -GPWRDMGWTS0516(1000141001H000050380)FROM BEKKERSDAL MAIN RANK KHOMO-EA-HLABA STREET, LOAD, TURN LEFT INTO R28, PROCEED PAST SIMUNYE SETTLEMENT, PROCEED PASS FOUR WAY STOP, PROCEED ALONG R28 TO ENGEN GARAGE, DROP OFF AND PICK UP, THEN PROCEED STRAIGHT ALONG A ROAD LEADING TO VEREENIGING THEN TURN LEFT INTO A ROAD LEADING TO POORTJIE TAXI RANK, DROP OFF AND LOAD AND RETURN THE SAME ROUTE.
- 7.1.1.2. WESTONARIA MAIN TAXI RANK (DAVIES STREET) (Origin), WESTERN AREAS MINE MAIN TAXI RANK (Destination) - GPWRDMGWTS0508(1000141001GV00050381)FROM WESTONARIA DAVIES STREET RANK, LOAD, PROCEED INTO PRESIDENT STREET, PROCEED INTO VAN RIEBECK STREET, PROCEED INTO NEPTUNUS STREET, THEN TURN RIGHT INTO R28, PROCEED AND TURN LEFT INTO N12, THEN TURN RIGHT INTO A PRIVATE ROAD LEADING STRAIGHT TO WESTERN AREAS MINE TAXI RANK, DROP OFF AND LOAD AND RETURN THE SAME ROUTE.
- 7.1.1.3. BEKKERSDAL MAIN TAXI RANK KHOMO-EA-HLABA (Origin), LEEUDOORN MINE TAXI RANK (Destination) -GPWRDMGWTS0533(1000141001GY00050382)FROM BEKKERSDAL MAIN RANK, LOAD, TURN LEFT INTO KHOMO-EA-HLABA STREET, PROCEED AND TURN LEFT INTO R28, THEN TURN RIGHT INTO N12, TURN LEFT INTO PRIVATE ROAD PASSING GLENHARVIE, THEN TURN RIGHT INTO LEEUDORN MINE TAXI RANK, DROP OFF AND LOAD. AND RETURN SAME ROUTE
- 7.1.1.4. BEKKERSDAL MAIN TAXI RANK KHOMO-EA-HLABA (Origin), LIBANON MINE TAXI RANK (Destination) -GPWRDMGWTS0534(1000141001GZ00050383)FROM BEKEKRSDAL MAIN RANK, LOAD, TURN LEFT INTO KHOMO-EA-HLABA STREET, PROCEED AND TURN LEFT INTO R28, TURN RIGHT INTO VANDERBIJL STREET, TURN LEFT AND PROCEED OVER RAILWAY LINE, TURN RIGHT INTO BRIDGES STREET, THEN PROCEED STRAIGHT TO LIBANON MINE TAXI RANK, DROP OFF AND LOAD RETURN USING SAME ROUTE BACK TO BEKKERSDAL
- 7.1.1.5. BEKKERSDAL MAIN TAXI RANK KHOMO-EA-HLABA (Origin), KLOOF MINE TAXI RANK (Destination) -GWRDMGWTS0536(1000141001GX00050384)FROM BEKKERSDAL MAIN RANK, LOAD, TURN LEFT INTO

KHOMO-EA-HLABA STREET, PROCEED AND TURN LEFT INTO R28, TURN RIGHT INTO N12, THEN TURN LEFT INTO ROAD PASSING GLENHARVIE, THEN TURN LEFT INTO PRIVATE ROAD LEADING STRAIGHT TO KLOOF MINE TAXI RANK, DROP OFF AND LOAD AND RETURN BACK SAME ROUTE

- 7.1.1.6. BEKKERSDAL MAIN TAXI RANK KHOMO-EA-HLABA (Origin), CARLETONVILLE MAIN TAXI RANK (Destination) -GPWRDMGWTS0535(10001410000M10050385)FROM BEKKERSDAL MAIN RANK, LOAD, TURN LEFT INTO KHOMO-EA-HLABA STREET, PROCEED AND TURN LEFT INTO R28, PROCEED TILL FOUR-WAY STOP (JHB-POTCH), TURN RIGHT INTO N12 WEST, PROCEED AND TURN RIGHT INTO R501, PROCEED UNTIL FOUR-WAY STOP, TURN RIGHT INTO ADNEW STREET, PROCEED OVER RAILWAY LINE INTO AGATE STREET, PROCEED ACROSS ANNAN ROAD, PROCEED INTO ONXY AVENUE, THEN TURN LEFT INTO CARLETONVILLE TAXI RANK, DROP OFF AND LOAD AND BACK THE SAME ROUTE
- 7.1.1.7. BEKKERSDAL MAIN TAXI RANK KHOMO-EA-HLABA (Origin), ELISBURG MINE TAXI RANK (Destination) -GPWRDMGWTS0537(1000141001GW00050386)FROM BEKKERSDAL MAIN RANK, LOAD, TURN LEFT INTO KHOMO-EA-HLABA STREET, PROCEED AND TURN LEFT INTO R28,TURN RIGHT INTO N12, PROCEED STRAIGHT UNTIL TURNING RIGHT INTO ROAD PASSING HILLSHAVEN, TURN LEFT INTO ROAD LEADING TO ELISBURG MINE TAXI RANK, DROP OFF AND LOAD AND RETURN BACK TO BEKKERSDAL PASS WESTONARIA
- 7.1.1.8. BEKKERSDAL MAIN TAXI RANK KHOMO-EA-HLABA (Origin), VENTERSPOST AND TOWNSHIP PICK UP POINT NEXT TO POST OFFICE (Destination) - GPWRDMGWTS0532(1000141001H100050387)FROM BEKKERSDAL MAIN RANK, LOAD, TURN LEFT INTO KHOMO-EA-HLABA STREET, PROCEED STRAIGHT AND PASS THE R28, TURN RIGHT INTO A ROAD LEADING TO VENTERSPOST, PROCEED AND DROP OFF AT STOP SIGN, TURN RIGHT INTO VENTERSPOST PRIVATE ROAD, PROCEED AND ENTER VENTERSPOST TOWNSHIP TEMPORARY TAXI RANK NEXT TO POST OFFICE, DROP OFF AND LOAD. RETURN BACK THE SAME ROUTE
- 7.1.1.9. BEKKERSDAL MAIN TAXI RANK KHOMO-EA-HLABA (Origin), LERATON HOSPITAL TAXI RANK (Destination) -GPWRDMGWTS0531(1000141001H910050388)FROM BEKKERSDAL MAIN RANK, LOAD, TURN LEFT INTO KHOMO-EA-HLABA STREET, TURN LEFT INTO PANYA-PANYA STREET, PROCEED TO THE NORTH WEST EXIT, TURN RIGHT INTO THE ROAD BETWEEN R28 & R558, THEN STRAIGHT AND TURN LEFT INTO R559. THEN STRAIGHT AND PASS A FOURWAY STOP, AND LEFT INTO LERATONG HOSPITAL MAIN TAXI RANK, DROP OFF AND LOAD. AND RETURN SAME ROUTE
- 7.1.1.1 BEKKERSDAL MAIN TAXI RANK KHOMO-EA-HLABA (Origin), COOKE 1, 2,3 & DOORNKOP MINE TAXI RANK (Destination) - GPWRDMGWTS0530(1000141001HA10050389)FROM BEKKERSDAL MAIN RANK, LOAD, TURN LEFT INTO KHOMO-EA-HLABA STREET, TURN LEFT INTO PANYA-PANYA STREET, THEN PROCEED TOWARDS THE NORTH-WEST, EXIT INTO THE ROAD BETWEEN R28 & R559, THEN TURN RIGHT INTO COOKE 2 MINE RANK, DROP OFF AND LOAD, PROCEED TO COOKE 3 MINE RANK, DROP OFF AND LOAD,PROCEED TO COOKE 1 MINE RANK, DROP OFF AND LOAD,RETURN BACK TO R559, PROCEED AND TURN LEFT INTO R558, PROCEED AND RETURN THE SAME ROUTE TO BEKKERSDAL
- 7.1.1.1 BEKKERSDAL MAIN TAXI RANK KHOMO-EA-HLABA (Origin), LENASIA & BARA MAIN TAXI RANK (STATRADE ROUTE MALL) (Destination) - GPWRDMGWTS0521(1000141001H200050390)FROM BEKKERSDAL MAIN RANK, RIGHT INTO KHOMO-EA-HLABA STREET, LOAD, THEN TURN LEFT INTO R28, THEN TURN LEFT INTO N12 LEADING TO JOHANNESBURG, THEN TURN RIGHT INTO R558 LEADING TO LENASIA, THEN TURN LEFT AND PROCEED OVER THE RAILWAY CROSSING, PROCEED TO MAIN RANK TRADE ROUTE MALL, DROP OFF, THEN BACK TO N12 LEADING TO JOHANNESBURG, THEN TURN LEFT INTO OLD POTCHEFSTROOM ROAD, STRAIGHT, PASS PROTEA GARDENS MALL, DROP OFF, PROCEED TO MOROKA POLICE STATION, DROP OFF ALONG THE ROAD, PROCEED TO PIMVILLE, DROP OFF, PROCEED TO BARAGWANATH TAXI RANK, DROP OFF AND LOAD AND RETURN THE SAME ROUTE.
- 7.1.1.1 BEKKERSDAL MAIN TAXI RANK KHOMO-EA-HLABA (Origin), WESTERN AREAS MINE MAIN TAXI RANK (Destination) - GPWRDMGWTS0517(1000141001GV00050391)FROM BEKKERSDAL MAIN RANK KHOMO-EA-HLABA STREET, LOAD,TURN LEFT INTO R28 PROCEED, PROCEED PAST SIMUNYE SETTLEMENT, PROCEED TO FOUR WAY STOP, DROP OFF AND LOAD THEN TURN LEFT INTO N12, THEN TURN RIGHT INTO A PRIVATE ROAD LEADING STRAIGHT TO WESTERN AREAS MINE TAXI RANK, DROP OFF AND LOAD AND RETURN THE SAME ROUTE
- 7.1.1.1 BEKKERSDAL MAIN TAXI RANK KHOMO-EA-HLABA (Origin), WESTONARIA MAIN TAXI RANK (EDWARD STREET) (Destination) - GPWRDMGWTS0505(1000141001GU00050392)FROM BEKKERSDAL MAIN TAXI RANK, LOAD, TURN RIGHT INTO KHOMO-EA-HLABA STREET, PROCEED AND TURN LEFT INTO R28, PROCEED AND TURN RIGHT

INTO VAN DER BEIJL STREET. DROP OFF AND PICK UP, PROCEED TO GRINAKER, DROP OFF AND PICK UP, THEN TURN LEFT TO RAILWAY CROSSING, THEN TURN RIGHT INTO INDUSTRIAL AREA INTO DARFCALL STREET, PROCEED AND TURN LEFT INTO EDWARD AVENUE, PROCEED AND TURN RIGHT INTO THE WESTONARIA EDWARD STREET TAXI RANK. DROP OFF AND LOAD.

RETURN THE SAM EROUTE

ALTERNATIVELY: FROM R28, DROP OFF AT REAKAGA ROAD, PROCEED AND TURN BACK INTO EDWARD STREET, PROCEED ON EDWARD AND DROP OFF ALONG THE ROAD, PROCEED UNTIL YOU EBTER THE WESTONARION EDWARD STREET TAXI RANK

RETURN: TURN RIGHT INTO FORBES STREET, TURN LEFT INTO BOTHA STREET, TURN RIGHT INTO EDWARD STREET, AND PROCEED THROUGH THE SAME ROUTE TO BEKKERSDAL MAIN TAXI RANK.

- 7.1.1.1 BEKKERSDAL MAIN TAXI RANK KHOMO-EA-HLABA (Origin), CARLETONVILLE MAIN TAXI RANK (Destination) -GPWRDMGWTS0529(10001410000M10050393)FROM BEKKERSDAL TAXI RANK ON KHOMO-EA-HLABA STREET, LOAD, TURN LEFT INTO R28, PROCEED PAST SIMUNYE SETTLEMENT UNTIL FOURWAY STOP (JOHANNESBURG-POTCHEFSTROOM). TURN RIGHT INTO N12 WEST, PROCEED AND TURN RIGHT INTO R501, PROCEED TO COROBRICK, DROP OFF, PROCEED TO EAST-DRIEFONTEIN ROAD, DROP OFF, PROCEED TO WEST-DRIEFONTEIN ROAD, DROP OFF, PROCEED TO FOURWAY STOP, TURN RIGHT INTO AGNEW ROAD, PROCEED OVER RAILWAY LINE INTO AGATE STREET, PROCEED PASS ANNAN ROAD, THEN TURN INTO ONXY AVENUE, AND THEN TURN LEFT INTO CARLETONVILLE TAXI RANK, DROP OFF AND LOAD AND BACK THE SAME ROUTE
- 7.1.1.1 BEKKERSDAL MAIN TAXI RANK KHOMO-EA-HLABA (Origin), JOHANNESBURG WANDERES MAIN RANK (Destination) - GPWRDMGWTS0524(1000141001H600050394)FROM BEKKERSDAL TAXI RANK, LOAD, PROCEED INTO KHOMO-EA-HLABA STREET, PROCEED PASS BEKKERSDAL WEST CLINIC UNTIL STOP SIGN, TURN RIGHT INTO R28. AT THE FOUR-WAY STOP, TURN LEFT INTO N12, PROCEED PASS ZUURBEKOM GARAGE, DROP OFF AND PICK UP, PROCEED TO LENZ N12 ROBOT, DROP OFF ALONG THE ROAD, PROCEED PASS THE SOWETO TURN-OFF, PROCEED ON N12, TURN LEFT INTO M2 EAST AND THEN TURN INTO RISSIK STREET. TURN RIGHT INTO BREE STREET AND THEN TURN LEFT INTO WANDERERS STREET, PROCEED AND ENTER WANDERES TAXI RANK. DROP OFF AND LOAD AND BACK THE SAME ROUTE.
- 7.1.1.1 BEKKERSDAL MAIN TAXI RANK KHOMO-EA-HLABA (Origin), MACHAENENG TAXI RANK (Destination) -GPWRDMGWTS0547(1000141001H800050395)FROM BEKKERSDAL TAXI RANK, LOAD, TURN LEFT INTO KHOMO-EA-HLABA STREET, PROCEED AND TURN LEFT INTO R28 TO VEREENIGING, PROCEED AND PASS THE JHB-POTCH FOUR-WAY STOP. PROCEED ON R28 AND TURN LEFT INTO GOLDEN HIGHWAY, AND TURN RIGHT INTO EVATON. COLLECT HAWKERS FROM THE FOLLOWING ADDRESS – 293 AVENDAL RD, 276 BATES ROAD, 293 WEST ROAD, 380 AVONDAL ROAD, 277 AVONDAL RD BACK THE SAME ROUTE
- 7.1.1.1 WESTONARIA MAIN TAXI RANK (FORGES STREET) (Origin), RANDFONTEIN STATION MAIN TAXI RANK (Destination) - GPWRDMGWTS0501(1001GT1001G110050397)FROM WESTONARIA FORBES STREET MAIN TAXI RANK, LOAD, PROCEED INTO FORBES STREET, PROCEED INTO BOTHA STREET, PROCEED TO EDWARD STREET, PROCEED INTO R28, DROP-OFF AND LOAD NEXT TO SEGAETSHO ROAD, PROCEED TO NGQONYELA STREET, DROP -OFF AND PICK UP, PROCEED TO FOUR WAYS STOP, DROP OFF, PROCEED TO RANDFONTEIN MAIN REEF ROAD AND THEN TURN LEFT INTO TWEEDE STREET, TURN RIGHT INTO VILLAGE STREET, DROP OFF, PROCEED TO SUTHERLAND STREET, TURN RIGHT INTO RANDFONTEIN STATION MAIN TAXI RANK, DROP OFF AND LOAD. RETURN THE SAME ROUTE
- 7.1.1.1 BEKKERSDAL MAIN TAXI RANK KHOMO-EA-HLABA (Origin), RANDFONTEIN STATION MAIN TAXI RANK (Destination) - GPWRDMGWTS0525(1000141001G110050398)FROM KHOMO-EA-HLABA STREET, LOAD, TURN RIGHT INTO R28 TO RANDFONTEIN, PROCEED TO PELZVALLEY ROAD, DROP OFF AND PICK UP ALONG THE ROAD, PROCEED TO SEGAETSHO ROAD, DROP OFF AND PICK UP, PROCEED TO NGQONYELA STREET, DROP OFF AND PICK UP, PROCEED TO FOUR WAY STOP, DROP OFF, PROCEED TO RANDFONTEIN MAIN REEF ROAD, TURN LEFT INTO TWEEDE STREET, AND TURN RIGHT INTO VILLAGE STREET, DROP OFF, PROCEED TO SUTHERLAND STREET, TURN LEFT AND ENTER RANDFONTEIN STATION MAIN TAXI RANK, DROP OFF AND LOAD AND RETURN SAME ROUTE.
- 7.1.1.1 WESTONARIA MAIN TAXI RANK (DAVIES STREET) (Origin), POORTJIE MAIN TAXI RANK (Destination) -GPWRDMGWTS0515(1000VO1001H000050400)FROM WESTONARIA DAVIES STREET RANK, LOAD, PROCEED INTO PRESIDENT STREET, PROCEED INTO NEPTUNUS STREET, THEN TURN RIGHT INTO R28, PROCEED PASS FOUR WAY STOP, ALONG R28 DROP OFF, PROCEED TO ENGEN GARAGE DROP OFF AND PICK UP, PROCEED TO JACHFONTEIN, DROP OFF AND PICK UP, PROCEED AND TURN LEFT INTO A ROAD LEADING TO POORTJIE MAIN RANK, DROP OFF AND LOAD AND RETURN THE SAME ROUTE

- 7.1.1.2 WESTONARIA MAIN TAXI RANK (DAVIES STREET) (Origin), LEEUDOORN MINE TAXI RANK (Destination) -GPWRDMGWTS0512(1000VO1001GY00050399)FROM WESTONARIA DAVIES STREET MAIN RANK, LOAD, TURN LEFT INTO PRESIDENT STEIN STREET, PROCEED AND TURN RIGHT INTO VAN BIEBEEK STREET, TURN RIGHT INTO JAN BLIGNAUT ROAD, PROCEED AND JOIN N12 LEADING TO POTCEFSTROOM, THEN TURN LEFT INTO A PRIVATE ROAD, DROP OFF AND LOAD, PROCEED PASS GLENHARVIE, THEN TURN RIGHT INTO A PRIVATE ROAD LEADING TO LEEUDORN MINE TAXI RANK, DROP OFF AND LOAD AND RETURN THE SAME ROUTE
- 7.1.1.2 WESTONARIA MAIN TAXI RANK (DAVIES STREET) (Origin), ELISBURG MINE TAXI RANK (Destination) -GPWRDMGWTS0509(1000VO1001GW00050402)FROM WESTONARIA DAVIES STREET RANK, LOAD, PROCEED INTO PRESIDENT STREET, PROCEED INTO VAN RIEBEECK STREET, PROCEED INTO NEPTUNUS STREET, THEN TURN RIGHT INTO R28, PROCEED PASS FOUR WAY STOP, DROP OFF AND PICK UP ALONG R28, PROCEED INTO R28 ROAD LEADING TO VEREENIGING, THEN TURN RIGHT INTO A PRIVATE ROAD PASSING HILLSHAVEN, DROP OFF AND PICK UP, THEN PROCEED INTO D1520 ROAD, TURN LEFT INTO A PRIVATE ROAD LEADING TO ELISBURG MINE TAXI RANK. DROP OFF AND LOAD AND RETURN THE SAME ROUTE.
- 7.1.1.2 BEKKERSDAL MAIN TAXI RANK KHOMO-EA-HLABA (Origin), WESTERN AREAS MINE MAIN TAXI RANK (Destination) - GPWRDMGWTS0538(1000VO1001GV00050401)FROM BEKKERSDAL MAIN TAXI RANK, LOAD, TURN LEFT INTO KHOMO-EA-HLABA STREET, TURN LEFT INTO R28, PROCEED PAST SIMUNYE SETTLEMENT, TURN LEFT INTO N12, THEN TURN RIGHT INTO PRIVATE ROAD LEADING TO WESTERN AREAS MINE TAXI RANK, DROP OFF AND LOAD. AND RETURN THE SAME ROUTE
- 7.1.1.2 WESTONARIA MAIN TAXI RANK (DAVIES STREET) (Origin), KLOOF MINE TAXI RANK (Destination) -GPWRDMGWTS0510(1000VO1001GX00050404)FROM WESTONARIA DAVIES STREET TAXI RANK, LOAD, TURN LEFT INTO PRESIDENT STYN STREET, TURN RIGHT INTO VAN RIEBEECK STREET, TURN RIGHT INTO JAN BLIGNAUT STREET, THEN TURN RIGHT INTO N12 LEADING TO POTCHEFSTROOM, THEN TURN LEFT INTO A PRIVATE ROAD, DROP OFF AND PICK UP, TURN LEFT INTO BURNSKLOOF DRIVE, DROP OFF NEXT TO TOTAL GARAGE, PROCEED AND TURN LEFT INTO WATERKLOOF STREET, PROCEED PASS FOURWAY STOP, TURN RIGHT INTO BLOMSKLOOF DRIVE, PROCEED AND DROP OFF AND PICK UP AT SPAR, PROCEED AND TURN RIGHT INTO BLUILLIERSKLOOF STREET, DROP OFF, PROCEED AND TURN LEFT INTO POTEA AVENUE, DROP OFF, TURN BACK AT PINE STREET AND RETURN ALONG PROTEA AVENUE, TURN LEFT INTO GLENHARVIE ROAD, PROCEED PASS KLOOF MINE MAIN OFFICES, PROCEED AND TURN LEFT INTO HE KLOOF OLD POST OFFICES, PROCEED AND TURN RIGHT INTO THE MINE TAXI RANK, DROP OFF AND LOAD.RETURN THE SAME ROUTE
- 7.1.1.2 WESTONARIA MAIN TAXI RANK (DAVIES STREET) (Origin), LENASIA & BARA STATION MAIN TAXI RANK (TRADE ROUTE MALL) (Destination) GPWRDMGWTS0522(1000VO1001H300050403)FROM WESTONARIA DAVIES STREET RANK, LOAD, PROCEED INTO PRESIDENT STREET, PROCEED INTO VAN RIEBEECK STREET, PROCEED INTO NEPUTUNUS STREET, TURN RIGHT INTO R28, THEN LEFT INTO N12, PROCEED TO ZUURBEKOM GARAGE, DROP OFF AND LOAD, PROCEED INTO R558, LEADING TO LENASIA, PROCEED OVER THE RAILWAY CROSSING, PROCEED TO TRADE ROUTE MALL MAIN RANK, DROP OFF BACK, RETURN BACK TO N12 LEADING TO JOHANNESBURG, THEN TURN LEFT INTO OLD POTCHEFSTROOM ROAD, PROCEED TO PROTEA GARDEN MALL, DROP OFF, PROCEED TO MOROKA POLICE STATION, DROP OFF ALONG THE ROAD, PROCEED TO PIMVILLE, DROP OFF ALONG THE ROAD , PROCEED TO BARAGWANATH TAXI RANK, DROP OFF AND LOAD. AND RETURN THE SAME ROUTE
- 7.1.1.2 WESTONARIA MAIN TAXI RANK (EDWARD STREET) (Origin), COOKE 3 MINE TAXI RANK (Destination) -GPWRDMGWTS0527(1001GU1001HB10050405)FROM WESTONARIA EDWARD STREET MAIN TAXI RANK, LOAD, TURN RIGHT FORBES STREET, PROCEED AND TURN LEFT INTO VAN REEBIEK STREET, TURN LEFT INTO NEPTUNUS STREET, TURN RIGHT INTO R28, TURN LEFT INTO N12, PROCEED PASS SIMUNYE EXT 4, TURN LEFT INTO COOK SECTION PRIVATE RD, PROCEED ACROSS RAILWAY LINE, PROCEED AND ENTER COOK 3 MINE TAXI RANK, DROP OFF AND LOAD. RETURN THE SAME ROUTE
- 7.1.1.2 WESTONARIA MAIN TAXI RANK (DAVIES STREET) (Origin), VENTERSPOST AND TOWNSHIP PICK UP POINT NEXT TO POST OFFICE (Destination) - GPWRDMGWTS0520(1001GU1001H100050406)FROM WESTONARIA FORBES RANK, LOAD, TURN LEFT INTO FORBES STREET, THEN LEFT INTO CONDRINGTON STREET, THEN RIGHT OVER THE RAILWAY CROSSING, PROCEED AND TURN LEFT INTO VANDERBIJL STREET, PROCEED STRAIGHT TO VENTERPOST MINE, DROP OFF AND LOAD, THEN PROCEED TO VENTERPOST TOWNSHIP, DROP OFF AND LOAD. AND RETURN THE SAME ROUTE.

- 7.1.1.2 BEKKERSDAL MAIN TAXI RANK KHOMO-EA-HLABA (Origin), LEEUDOORN MINE TAXI RANK (Destination) -GPWRDMGWTS0511(1001H51001GY00051613)FROM BEKKERSDAL MAIN TAXI RANK, LOAD, TURN RIGHT INTO KHOMO-EA-HLABA STREET, PROCEED TO R28 ROAD, TURN LEFT INTO R28, THEN TURN RIGHT INTO N12, LEADING TO POTCHEFSTROOM, THEN TURN LEFT INTO A PRIVATE ROAD, DROP OFF AND LOAD, PROCEED PASS GLENHARVIE, THEN TURN RIGHT INTO A PRIVATE ROAD LEADING TO LEEUDORN MINE TAXI RANK DROP OFF AND LOAD AND RETURN THE SAME ROUTE.
- 7.1.1.2 WESTONARIA MAIN TAXI RANK (DAVIES STREET) (Origin), RANDFONTEIN STATION MAIN TAXI RANK (Destination) - GPWRDMGWTS0526(1001GT1001G110050407)FROM FORBES STREET TAXI RANK, LOAD, PROCEED INTO FORBES STREET, PROCEED INTO BOTHA STREET, PROCEED UP TO EDWARDS STREET, TURN RIGHT INTO R28, PROCEED TO PEZVALLEY ROAD, DROP OFF, PROCEED TO SEGAETSHO ROAD DROP OFF, PROCEED TO NGQONYELA STREET, DROP OFF, PROCEED TO FOUR-WAY STOP, DROP OFF, PROCEED TO MAIN REEF ROAD IN RANDFONTEIN, TURN LEFT INTO TWEEDE STREET, TURN RIGHT INTO VILLAGE STREET, DROP OFF, PROCEED TO SUTHERLAND STREET, TURN LEFT INTO RANDFONTEIN STATION TAXI RANK, DROP OFF AND LOAD AND RETURN THE SAME ROUTE.
- 7.1.1.2 WESTONARIA MAIN TAXI RANK (DAVIES STREET) (Origin), CARLETONVILLE MAIN TAXI RANK (Destination) -GPWRDMGWTS0528(1000VO10000M10051617)FROM DAVIES STREET TAXI RANK, LOAD, PROCEED INTO ALLEN STREET, TURN RIGHT INTO BOTHA STREET, TURN LEFT INTO LIBANON GOLD MINE PRIVATE ROAD, THEN TURN RIGHT INTO N12 (JOHANNESBURG-POTCHEFSTROOM ROAD), THEN TURN RIGHT INTO R501, PROCEED PASS COROBRICK, DROP OFF, PROCEED TO EAST-DRIEFONTEIN ROAD, DROP OFF, PROCEED TO WEST-DRIEFONTEIN ROAD, DROP OFF, PROCEED TO FOUR WAY STOP, TURN INTO AGNEW STREET, PROCEED OVER RAILWAY LINE INTO AGATE STREET,PROCEED PASS ANNAN ROAD, THEN TURN INTO ONYX AVENUE, THEN TURN LEFT INTO CARLETONVILLE TAXI RANK, DROP OFF AND LOAD. AND BACK SAME ROUTE.
- 7.1.1.3 WESTONARIA MAIN TAXI RANK (DAVIES STREET) (Origin), LIBANON MINE TAXI RANK (Destination) -GPWRDMGWTS0514(1000VO1001GZ00051614)FROM WESTONARIA DAVIES STREET TAXI RANK, LOAD, TURN LEFT INTO PRESIDENT STYN STREET, TURN RIGHT INTO BOTHA STREET WHICH JOINS BRIDGES STREET, THEN PROCEED STRAIGHT TO LIBANON MINE TAXI RANK. DROP OFF AND LOAD. AND RETURN THE SAME ROUTE
- 7.1.1.3 BEKKERSDAL MAIN TAXI RANK KHOMO-EA-HLABA (Origin), LIBANON MINE TAXI RANK (Destination) -GPWRDMGWTS0513(1001H51001GZ00050376)FROM BEKEKRSDAL MAIN RANK, LOAD, TURN LEFT INTO KHOMO-EA-HLABA STREET, PROCEED TO R28 ROAD,TURN LEFT INTO R28, TURN RIGHT INTO VANDERBIJL STREET, TURN LEFT AND PROCEED OVER THE RAIL-WAY CROSSING,THEN TURN RIGHT AND LEFT THEN PROCEED STRAIGHT AND TURN RIGHT INTO BRIDGES STREET, PROCEED STRAIGHT TO LIBANON MINE TAXI RANK, DROP OFF AND LOAD RETURN USING SAME ROUTE BACK TO BEKKERSDAL
- 7.1.1.3 BEKKERSDAL MAIN TAXI RANK KHOMO-EA-HLABA (Origin), POORTJIE MAIN TAXI RANK (Destination) -GWRDMGWTS0539(1001H51001H000050377)FROM BEKKERSDAL KHOMO-EA-HLABA TAXI RANK, LOAD, TURN LEFT INTO KHOMO-EA-HLABA STREET, PROCEED AND TURN LEFT INTO R28, PROCEED PASS FOURWAY STOP (JHB-POTCH), PROCEED ON R28 AND ENTER POORTJIE MAIN TAXI RANK, DROP OFF AND LOAD AND BACK USING SAME ROUTE TO BEKKERSDAL VIA WESTONARIA
- 7.1.1.3 BEKKERSDAL MAIN TAXI RANK KHOMO-EA-HLABA (Origin), KLOOF MINE TAXI RANK (Destination) -GPWRDMGWTS0519(1001H51001GX00050378)FROM BEKKERSDAL MAIN RANK INTO KHOMO-EA-HLABA STREET, LOAD, TURN LEFT INTO R28, PROCEED PAST SIMUNYE SETTLEMENT INTO FOURWAY STOP, THEN TURN RIGHT INTO N12, PROCEED TILL PROTEA, DROP OFF AND LOAD ALONG THE ROAD, PROCEED TILL LIBANON PRIVATE ROAD, DROP OFF AND PICK UP ALONG THE ROAD, PROCEED AND TURN LEFT INTO GLENHARVIE PRIVATE ROAD, PROCEED AND TURN LEFT INTO BARNSKLOOF DRIVE, DROP OFF AND PICK UP NEXT TO TOTAL GARAGE, PROCEED AND DROP OFF ALONG THE ROAD TILL STOP SIGN, THEN TURN LEFT INTO WATERSKLOOF STREET, PROCEED PASSING FOUR-WAY STOP, TURN RIGHT INTO BLOMSKLOOF STREET, DROP OFF AND PICK UP AT SPAR, PROCEED AND TURN RIGHT INTO DEVILLIERS KLOOF STREET, DROP OFF AND PICK UP TILL T-JUNCTION, TURN LEFT INTO PROTEA STREET, PROCEED AND DROP OFF/PICK UP TILL PINE STREET AND RETURN THE SAME ROUTE, TURN LEFT INTO GLENHARVIE/KLOOF PRIVATE ROAD, PROCEED PASS KLOOF MINE OFFICES, DROP OFF AND PICK UP ALONG THE ROAD, PROCEED TO THREE WAY STOP AND TURN LEFT INTO KLOOF MINE TAXI RANK, DROP OFF AND LOAD AND BACK THE SAME ROUTE.
- 7.1.1.3 BEKKERSDAL MAIN TAXI RANK KHOMO-EA-HLABA (Origin), ELISBURG MINE TAXI RANK (Destination) -GPWRDMGWTS0518(1000141001GW00050379)FROM BEKKERSDAL MAIN RANK INTO KHOMO-EA-HLABA STREET, LOAD; PROCEED TO R28 ROAD, TURN LEFT INTO R28, THEN PROCEED STRAIGHT AND CROSS THE FOUR WAY STOP, DROP OFF AND PICK UP, THEN TURN RIGHT INTO A ROAD WHICH PASSES HILLSHAVEN,

THEN TURN LEFT INTO A ROAD LEADING TOWARD THE MINE AND TURN LEFT INTO A PRIVATE MINE ROAD LEADING TO ELISBURG MINE RANK AND RETURN THE SAME ROUTE

1) AOGPGP0110154 2) MZ SONDLANA 5909035833083 9	3) 2553 DOORNKOP EXT1, SUNRISE, ROODEPOORT, 1724 GREATER WESTONARIA TRANSPORT SERVICES
4) not available New OL	5) 1 x 13 (Seating)
6)	Gazette Number: WR30 (18 Apr 2012)

7.1.) Proposed List of Routes

7.1.1.) Minibus taxi-type service

- 7.1.1.1. BEKKERSDAL MAIN TAXI RANK KHOMO-EA-HLABA (Origin), KLOOF MINE TAXI RANK (Destination) -GPWRDMGWTS0519(1001H51001GX00050378)FROM BEKKERSDAL MAIN RANK INTO KHOMO-EA-HLABA STREET, LOAD, TURN LEFT INTO R28, PROCEED PAST SIMUNYE SETTLEMENT INTO FOURWAY STOP, THEN TURN RIGHT INTO N12, PROCEED TILL PROTEA, DROP OFF AND LOAD ALONG THE ROAD, PROCEED TILL LIBANON PRIVATE ROAD, DROP OFF AND PICK UP ALONG THE ROAD, PROCEED AND TURN LEFT INTO GLENHARVIE PRIVATE ROAD, PROCEED AND TURN LEFT INTO BARNSKLOOF DRIVE, DROP OFF AND PICK UP NEXT TO TOTAL GARAGE, PROCEED AND DROP OFF ALONG THE ROAD TILL STOP SIGN, THEN TURN LEFT INTO WATERSKLOOF STREET, PROCEED PASSING FOUR-WAY STOP, TURN RIGHT INTO BLOMSKLOOF STREET, DROP OFF AND PICK UP AT SPAR, PROCEED AND TURN RIGHT INTO DEVILLIERS KLOOF STREET, DROP OFF AND PICK UP AT SPAR, PROCEED AND TURN RIGHT INTO DEVILLIERS KLOOF STREET, DROP OFF AND PICK UP TILL T-JUNCTION, TURN LEFT INTO PROTEA STREET, PROCEED AND DROP OFF/PICK UP TILL PINE STREET AND RETURN THE SAME ROUTE, TURN LEFT INTO GLENHARVIE/KLOOF PRIVATE ROAD, PROCEED PASS KLOOF MINE OFFICES, DROP OFF AND PICK UP ALONG THE ROAD, PROCEED TO THREE WAY STOP AND TURN LEFT INTO KLOOF MINE TAXI RANK, DROP OFF AND LOAD AND BACK THE SAME ROUTE.
- 7.1.1.2. BEKKERSDAL MAIN TAXI RANK KHOMO-EA-HLABA (Origin), POORTJIE MAIN TAXI RANK (Destination) -GWRDMGWTS0539(1001H51001H000050377)FROM BEKKERSDAL KHOMO-EA-HLABA TAXI RANK, LOAD, TURN LEFT INTO KHOMO-EA-HLABA STREET, PROCEED AND TURN LEFT INTO R28, PROCEED PASS FOURWAY STOP (JHB-POTCH), PROCEED ON R28 AND ENTER POORTJIE MAIN TAXI RANK, DROP OFF AND LOAD AND BACK USING SAME ROUTE TO BEKKERSDAL VIA WESTONARIA
- 7.1.1.3. WESTONARIA MAIN TAXI RANK (DAVIES STREET) (Origin), LIBANON MINE TAXI RANK (Destination) -GPWRDMGWTS0514(1000VO1001GZ00051614)FROM WESTONARIA DAVIES STREET TAXI RANK, LOAD, TURN LEFT INTO PRESIDENT STYN STREET, TURN RIGHT INTO BOTHA STREET WHICH JOINS BRIDGES STREET, THEN PROCEED STRAIGHT TO LIBANON MINE TAXI RANK. DROP OFF AND LOAD. AND RETURN THE SAME ROUTE
- 7.1.1.4. BEKKERSDAL MAIN TAXI RANK KHOMO-EA-HLABA (Origin), LEEUDOORN MINE TAXI RANK (Destination) -GPWRDMGWTS0511(1001H51001GY00051613)FROM BEKKERSDAL MAIN TAXI RANK, LOAD, TURN RIGHT INTO KHOMO-EA-HLABA STREET, PROCEED TO R28 ROAD, TURN LEFT INTO R28, THEN TURN RIGHT INTO N12, LEADING TO POTCHEFSTROOM, THEN TURN LEFT INTO A PRIVATE ROAD, DROP OFF AND LOAD, PROCEED PASS GLENHARVIE, THEN TURN RIGHT INTO A PRIVATE ROAD LEADING TO LEEUDORN MINE TAXI RANK DROP OFF AND LOAD AND RETURN THE SAME ROUTE.
- 7.1.1.5. WESTONARIA MAIN TAXI RANK (DAVIES STREET) (Origin), CARLETONVILLE MAIN TAXI RANK (Destination) -GPWRDMGWTS0528(1000VO10000M10051617)FROM DAVIES STREET TAXI RANK, LOAD, PROCEED INTO ALLEN STREET, TURN RIGHT INTO BOTHA STREET, TURN LEFT INTO LIBANON GOLD MINE PRIVATE ROAD, THEN TURN RIGHT INTO N12 (JOHANNESBURG-POTCHEFSTROOM ROAD), THEN TURN RIGHT INTO R501, PROCEED PASS COROBRICK, DROP OFF, PROCEED TO EAST-DRIEFONTEIN ROAD, DROP OFF, PROCEED TO WEST-DRIEFONTEIN ROAD, DROP OFF, PROCEED TO FOUR WAY STOP, TURN INTO AGNEW STREET, PROCEED OVER RAILWAY LINE INTO AGATE STREET,PROCEED PASS ANNAN ROAD, THEN TURN INTO ONYX AVENUE, THEN TURN LEFT INTO CARLETONVILLE TAXI RANK, DROP OFF AND LOAD. AND BACK SAME ROUTE.
- 7.1.1.6. WESTONARIA MAIN TAXI RANK (DAVIES STREET) (Origin), RANDFONTEIN STATION MAIN TAXI RANK (Destination) - GPWRDMGWTS0526(1001GT1001G110050407)FROM FORBES STREET TAXI RANK, LOAD, PROCEED INTO FORBES STREET, PROCEED INTO BOTHA STREET, PROCEED UP TO EDWARDS STREET, TURN RIGHT INTO R28, PROCEED TO PEZVALLEY ROAD, DROP OFF, PROCEED TO SEGAETSHO ROAD DROP OFF, PROCEED TO NGQONYELA STREET, DROP OFF, PROCEED TO FOUR-WAY STOP, DROP OFF, PROCEED TO MAIN REEF ROAD IN RANDFONTEIN, TURN LEFT INTO TWEEDE STREET, TURN RIGHT INTO VILLAGE STREET, DROP OFF, PROCEED TO SUTHERLAND STREET, TURN LEFT INTO RANDFONTEIN STATION TAXI

RANK, DROP OFF AND LOAD AND RETURN THE SAME ROUTE.

- 7.1.1.7. WESTONARIA MAIN TAXI RANK (DAVIES STREET) (Origin), VENTERSPOST AND TOWNSHIP PICK UP POINT NEXT TO POST OFFICE (Destination) - GPWRDMGWTS0520(1001GU1001H100050406)FROM WESTONARIA FORBES RANK, LOAD, TURN LEFT INTO FORBES STREET, THEN LEFT INTO CONDRINGTON STREET, THEN RIGHT OVER THE RAILWAY CROSSING, PROCEED AND TURN LEFT INTO VANDERBIJL STREET, PROCEED STRAIGHT TO VENTERPOST MINE, DROP OFF AND LOAD, THEN PROCEED TO VENTERPOST TOWNSHIP, DROP OFF AND LOAD. AND RETURN THE SAME ROUTE.
- 7.1.1.8. WESTONARIA MAIN TAXI RANK (EDWARD STREET) (Origin), COOKE 3 MINE TAXI RANK (Destination) -GPWRDMGWTS0527(1001GU1001HB10050405)FROM WESTONARIA EDWARD STREET MAIN TAXI RANK, LOAD, TURN RIGHT FORBES STREET, PROCEED AND TURN LEFT INTO VAN REEBIEK STREET, TURN LEFT INTO NEPTUNUS STREET, TURN RIGHT INTO R28, TURN LEFT INTO N12, PROCEED PASS SIMUNYE EXT 4, TURN LEFT INTO COOK SECTION PRIVATE RD, PROCEED ACROSS RAILWAY LINE, PROCEED AND ENTER COOK 3 MINE TAXI RANK, DROP OFF AND LOAD. RETURN THE SAME ROUTE
- 7.1.1.9. WESTONARIA MAIN TAXI RANK (DAVIES STREET) (Origin), KLOOF MINE TAXI RANK (Destination) -GPWRDMGWTS0510(1000VO1001GX00050404)FROM WESTONARIA DAVIES STREET TAXI RANK, LOAD, TURN LEFT INTO PRESIDENT STYN STREET, TURN RIGHT INTO VAN RIEBEECK STREET, TURN RIGHT INTO JAN BLIGNAUT STREET, THEN TURN RIGHT INTO N12 LEADING TO POTCHEFSTROOM, THEN TURN LEFT INTO A PRIVATE ROAD, DROP OFF AND PICK UP, TURN LEFT INTO BURNSKLOOF DRIVE, DROP OFF NEXT TO TOTAL GARAGE, PROCEED AND TURN LEFT INTO WATERKLOOF STREET, PROCEED PASS FOURWAY STOP, TURN RIGHT INTO BLOMSKLOOF DRIVE, PROCEED AND DROP OFF, AND PICK UP AT SPAR, PROCEED AND TURN RIGHT INTO BLOMSKLOOF STREET, DROP OFF, PROCEED AND TURN LEFT INTO PROTEA AVENUE, DROP OFF, TURN BACK AT PINE STREET AND RETURN ALONG PROTEA AVENUE, TURN LEFT INTO GLENHARVIE ROAD, PROCEED PASS KLOOF MINE MAIN OFFICES, PROCEED AND TURN LEFT INTO THE KLOOF OLD POST OFFICES, PROCEED AND TURN RIGHT INTO THE MINE MAIN GATE, PROCEED INTO THE MINE TAXI RANK, DROP OFF AND LOAD.RETURN THE SAME ROUTE
- 7.1.1.1 WESTONARIA MAIN TAXI RANK (DAVIES STREET) (Origin), LENASIA & BARA STATION MAIN TAXI RANK (TRADE ROUTE MALL) (Destination) GPWRDMGWTS0522(1000VO1001H300050403)FROM WESTONARIA DAVIES STREET RANK, LOAD, PROCEED INTO PRESIDENT STREET, PROCEED INTO VAN RIEBEECK STREET, PROCEED INTO NEPUTUNUS STREET, TURN RIGHT INTO R28, THEN LEFT INTO N12, PROCEED TO ZUURBEKOM GARAGE, DROP OFF AND LOAD, PROCEED INTO R558, LEADING TO LENASIA, PROCEED OVER THE RAILWAY CROSSING, PROCEED TO TRADE ROUTE MALL MAIN RANK, DROP OFF BACK, RETURN BACK TO N12 LEADING TO JOHANNESBURG, THEN TURN LEFT INTO OLD POTCHEFSTROOM ROAD, PROCEED TO PROTEA GARDEN MALL, DROP OFF, PROCEED TO MOROKA POLICE STATION, DROP OFF ALONG THE ROAD, PROCEED TO PINVILLE, DROP OFF ALONG THE ROAD, PROCEED TO BARAGWANATH TAXI RANK, DROP OFF AND LOAD. AND RETURN THE SAME ROUTE
- 7.1.1.1 BEKKERSDAL MAIN TAXI RANK KHOMO-EA-HLABA (Origin), WESTERN AREAS MINE MAIN TAXI RANK (Destination) - GPWRDMGWTS0538(1000VO1001GV00050401)FROM BEKKERSDAL MAIN TAXI RANK, LOAD, TURN LEFT INTO KHOMO-EA-HLABA STREET, TURN LEFT INTO R28, PROCEED PAST SIMUNYE SETTLEMENT, TURN LEFT INTO N12, THEN TURN RIGHT INTO PRIVATE ROAD LEADING TO WESTERN AREAS MINE TAXI RANK, DROP OFF AND LOAD. AND RETURN THE SAME ROUTE
- 7.1.1.1 WESTONARIA MAIN TAXI RANK (DAVIES STREET) (Origin), POORTJIE MAIN TAXI RANK (Destination) -GPWRDMGWTS0515(1000VO1001H000050400)FROM WESTONARIA DAVIES STREET RANK, LOAD, PROCEED INTO PRESIDENT STREET, PROCEED INTO NEPTUNUS STREET, THEN TURN RIGHT INTO R28, PROCEED PASS FOUR WAY STOP, ALONG R28 DROP OFF, PROCEED TO ENGEN GARAGE DROP OFF AND PICK UP, PROCEED TO JACHFONTEIN, DROP OFF AND PICK UP, PROCEED AND TURN LEFT INTO A ROAD LEADING TO POORTJIE MAIN RANK, DROP OFF AND LOAD AND RETURN THE SAME ROUTE
- 7.1.1.1 WESTONARIA MAIN TAXI RANK (DAVIES STREET) (Origin), ELISBURG MINE TAXI RANK (Destination) -GPWRDMGWTS0509(1000VO1001GW00050402)FROM WESTONARIA DAVIES STREET RANK, LOAD, PROCEED INTO PRESIDENT STREET, PROCEED INTO VAN RIEBEECK STREET, PROCEED INTO NEPTUNUS STREET, THEN TURN RIGHT INTO R28, PROCEED PASS FOUR WAY STOP, DROP OFF AND PICK UP ALONG R28, PROCEED INTO R28 ROAD LEADING TO VEREENIGING, THEN TURN RIGHT INTO A PRIVATE ROAD PASSING HILLSHAVEN, DROP OFF AND PICK UP, THEN PROCEED INTO D1520 ROAD, TURN LEFT INTO A PRIVATE ROAD LEADING TO ELISBURG MINE TAXI RANK. DROP OFF AND LOAD AND RETURN THE SAME ROUTE.

- 7.1.1.1 WESTONARIA MAIN TAXI RANK (DAVIES STREET) (Origin), LEEUDOORN MINE TAXI RANK (Destination) -GPWRDMGWTS0512(1000VO1001GY00050399)FROM WESTONARIA DAVIES STREET MAIN RANK, LOAD, TURN LEFT INTO PRESIDENT STEIN STREET, PROCEED AND TURN RIGHT INTO VAN BIEBEEK STREET, TURN RIGHT INTO JAN BLIGNAUT ROAD, PROCEED AND JOIN N12 LEADING TO POTCEFSTROOM, THEN TURN LEFT INTO A PRIVATE ROAD, DROP OFF AND LOAD, PROCEED PASS GLENHARVIE, THEN TURN RIGHT INTO A PRIVATE ROAD LEADING TO LEEUDORN MINE TAXI RANK, DROP OFF AND LOAD AND RETURN THE SAME ROUTE
- 7.1.1.1 BEKKERSDAL MAIN TAXI RANK KHOMO-EA-HLABA (Origin), RANDFONTEIN STATION MAIN TAXI RANK (Destination) - GPWRDMGWTS0525(1000141001G110050398)FROM KHOMO-EA-HLABA STREET, LOAD, TURN RIGHT INTO R28 TO RANDFONTEIN, PROCEED TO PELZVALLEY ROAD, DROP OFF AND PICK UP ALONG THE ROAD, PROCEED TO SEGAETSHO ROAD, DROP OFF AND PICK UP, PROCEED TO NGQONYELA STREET, DROP OFF AND PICK UP, PROCEED TO FOUR WAY STOP, DROP OFF, PROCEED TO RANDFONTEIN MAIN REEF ROAD, TURN LEFT INTO TWEEDE STREET, AND TURN RIGHT INTO VILLAGE STREET, DROP OFF, PROCEED TO SUTHERLAND STREET, TURN LEFT AND ENTER RANDFONTEIN STATION MAIN TAXI RANK, DROP OFF AND LOAD AND RETURN SAME ROUTE.
- 7.1.1.1 BEKKERSDAL MAIN TAXI RANK KHOMO-EA-HLABA (Origin), JOHANNESBURG WANDERES MAIN RANK (Destination) - GPWRDMGWTS0524(1000141001H600050394)FROM BEKKERSDAL TAXI RANK, LOAD, PROCEED INTO KHOMO-EA-HLABA STREET, PROCEED PASS BEKKERSDAL WEST CLINIC UNTIL STOP SIGN, TURN RIGHT INTO R28. AT THE FOUR-WAY STOP, TURN LEFT INTO N12, PROCEED PASS ZUURBEKOM GARAGE, DROP OFF AND PICK UP, PROCEED TO LENZ N12 ROBOT, DROP OFF ALONG THE ROAD, PROCEED PASS THE SOWETO TURN-OFF, PROCEED ON N12, TURN LEFT INTO M2 EAST AND THEN TURN INTO RISSIK STREET. TURN RIGHT INTO BREE STREET AND THEN TURN LEFT INTO WANDERERS STREET, PROCEED AND ENTER WANDERES TAXI RANK. DROP OFF AND LOAD AND BACK THE SAME ROUTE.
- 7.1.1.1 WESTONARIA MAIN TAXI RANK (FORGES STREET) (Origin), RANDFONTEIN STATION MAIN TAXI RANK (Destination) - GPWRDMGWTS0501(1001GT1001G110050397)FROM WESTONARIA FORBES STREET MAIN TAXI RANK, LOAD, PROCEED INTO FORBES STREET, PROCEED INTO BOTHA STREET, PROCEED TO EDWARD STREET, PROCEED INTO R28, DROP-OFF AND LOAD NEXT TO SEGAETSHO ROAD, PROCEED TO NGQONYELA STREET, DROP -OFF AND PICK UP, PROCEED TO FOUR WAYS STOP, DROP OFF, PROCEED TO RANDFONTEIN MAIN REEF ROAD AND THEN TURN LEFT INTO TWEEDE STREET, TURN RIGHT INTO VILLAGE STREET, DROP OFF, PROCEED TO SUTHERLAND STREET, TURN RIGHT INTO RANDFONTEIN STATION MAIN TAXI RANK, DROP OFF AND LOAD. RETURN THE SAME ROUTE
- 7.1.1.1 BEKKERSDAL MAIN TAXI RANK KHOMO-EA-HLABA (Origin), MACHAENENG TAXI RANK (Destination) -GPWRDMGWTS0547(1000141001H800050395)FROM BEKKERSDAL TAXI RANK, LOAD, TURN LEFT INTO KHOMO-EA-HLABA STREET, PROCEED AND TURN LEFT INTO R28 TO VEREENIGING, PROCEED AND PASS THE JHB-POTCH FOUR-WAY STOP. PROCEED ON R28 AND TURN LEFT INTO GOLDEN HIGHWAY, AND TURN RIGHT INTO EVATON. COLLECT HAWKERS FROM THE FOLLOWING ADDRESS – 293 AVENDAL RD, 276 BATES ROAD, 293 WEST ROAD, 380 AVONDAL ROAD, 277 AVONDAL RD BACK THE SAME ROUTE
- 7.1.1.1 BEKKERSDAL MAIN TAXI RANK KHOMO-EA-HLABA (Origin), CARLETONVILLE MAIN TAXI RANK (Destination) -GPWRDMGWTS0529(10001410000M10050393)FROM BEKKERSDAL TAXI RANK ON KHOMO-EA-HLABA STREET, LOAD, TURN LEFT INTO R28, PROCEED PAST SIMUNYE SETTLEMENT UNTIL FOURWAY STOP (JOHANNESBURG-POTCHEFSTROOM). TURN RIGHT INTO N12 WEST, PROCEED AND TURN RIGHT INTO R501, PROCEED TO COROBRICK, DROP OFF, PROCEED TO EAST-DRIEFONTEIN ROAD, DROP OFF, PROCEED TO WEST-DRIEFONTEIN ROAD, DROP OFF, PROCEED TO FOURWAY STOP, TURN RIGHT INTO AGNEW ROAD, PROCEED OVER RAILWAY LINE INTO AGATE STREET, PROCEED PASS ANNAN ROAD, THEN TURN INTO ONXY AVENUE, AND THEN TURN LEFT INTO CARLETONVILLE TAXI RANK, DROP OFF AND LOAD AND BACK THE SAME ROUTE
- 7.1.1.2 BEKKERSDAL MAIN TAXI RANK KHOMO-EA-HLABA (Origin), LENASIA & BARA MAIN TAXI RANK (STATRADE ROUTE MALL) (Destination) - GPWRDMGWTS0521(1000141001H200050390)FROM BEKKERSDAL MAIN RANK, RIGHT INTO KHOMO-EA-HLABA STREET, LOAD, THEN TURN LEFT INTO R28, THEN TURN LEFT INTO N12 LEADING TO JOHANNESBURG, THEN TURN RIGHT INTO R558 LEADING TO LENASIA, THEN TURN LEFT AND PROCEED OVER THE RAILWAY CROSSING, PROCEED TO MAIN RANK TRADE ROUTE MALL, DROP OFF, THEN BACK TO N12 LEADING TO JOHANNESBURG, THEN TURN LEFT INTO OLD POTCHEFSTROOM ROAD, STRAIGHT, PASS PROTEA GARDENS MALL, DROP OFF, PROCEED TO MOROKA POLICE STATION, DROP OFF ALONG THE ROAD, PROCEED TO PIMVILLE, DROP OFF, PROCEED TO BARAGWANATH TAXI RANK, DROP OFF AND LOAD AND RETURN THE SAME ROUTE.

7.1.1.2 BEKKERSDAL MAIN TAXI RANK KHOMO-EA-HLABA (Origin), WESTONARIA MAIN TAXI RANK (EDWARD STREET) (Destination) - GPWRDMGWTS0505(1000141001GU00050392)FROM BEKKERSDAL MAIN TAXI RANK, LOAD, TURN RIGHT INTO KHOMO-EA-HLABA STREET, PROCEED AND TURN LEFT INTO R28, PROCEED AND TURN RIGHT INTO VAN DER BEIJL STREET. DROP OFF AND PICK UP, PROCEED TO GRINAKER, DROP OFF AND PICK UP, THEN TURN LEFT TO RAILWAY CROSSING, THEN TURN RIGHT INTO INDUSTRIAL AREA INTO DARFCALL STREET, PROCEED AND TURN LEFT INTO EDWARD AVENUE, PROCEED AND TURN RIGHT INTO THE WESTONARIA EDWARD STREET TAXI RANK. DROP OFF AND LOAD.

RETURN THE SAM EROUTE

ALTERNATIVELY: FROM R28, DROP OFF AT REAKAGA ROAD, PROCEED AND TURN BACK INTO EDWARD STREET, PROCEED ON EDWARD AND DROP OFF ALONG THE ROAD, PROCEED UNTIL YOU EBTER THE WESTONARION EDWARD STREET TAXI RANK

- 7.1.1.2 BEKKERSDAL MAIN TAXI RANK KHOMO-EA-HLABA (Origin), WESTERN AREAS MINE MAIN TAXI RANK (Destination) - GPWRDMGWTS0517(1000141001GV00050391)FROM BEKKERSDAL MAIN RANK KHOMO-EA-HLABA STREET, LOAD,TURN LEFT INTO R28 PROCEED, PROCEED PAST SIMUNYE SETTLEMENT, PROCEED TO FOUR WAY STOP, DROP OFF AND LOAD THEN TURN LEFT INTO N12, THEN TURN RIGHT INTO A PRIVATE ROAD LEADING STRAIGHT TO WESTERN AREAS MINE TAXI RANK, DROP OFF AND LOAD AND RETURN THE SAME ROUTE
- 7.1.1.2 BEKKERSDAL MAIN TAXI RANK KHOMO-EA-HLABA (Origin), COOKE 1, 2,3 & DOORNKOP MINE TAXI RANK (Destination) - GPWRDMGWTS0530(1000141001HA10050389)FROM BEKKERSDAL MAIN RANK, LOAD, TURN LEFT INTO KHOMO-EA-HLABA STREET, TURN LEFT INTO PANYA-PANYA STREET, THEN PROCEED TOWARDS THE NORTH-WEST, EXIT INTO THE ROAD BETWEEN R28 & R559, THEN TURN RIGHT INTO COOKE 2 MINE RANK, DROP OFF AND LOAD, PROCEED TO COOKE 3 MINE RANK, DROP OFF AND LOAD,PROCEED TO COOKE 1 MINE RANK, DROP OFF AND LOAD,RETURN BACK TO R559, PROCEED AND TURN LEFT INTO R558, PROCEED AND RETURN THE SAME ROUTE TO BEKKERSDAL
- 7.1.1.2 BEKKERSDAL MAIN TAXI RANK KHOMO-EA-HLABA (Origin), ELISBURG MINE TAXI RANK (Destination) -GPWRDMGWTS0537(1000141001GW00050386)FROM BEKKERSDAL MAIN RANK, LOAD, TURN LEFT INTO KHOMO-EA-HLABA STREET, PROCEED AND TURN LEFT INTO R28,TURN RIGHT INTO N12, PROCEED STRAIGHT UNTIL TURNING RIGHT INTO ROAD PASSING HILLSHAVEN, TURN LEFT INTO ROAD LEADING TO ELISBURG MINE TAXI RANK, DROP OFF AND LOAD AND RETURN BACK TO BEKKERSDAL PASS WESTONARIA
- 7.1.1.2 BEKKERSDAL MAIN TAXI RANK KHOMO-EA-HLABA (Origin), LERATON HOSPITAL TAXI RANK (Destination) -GPWRDMGWTS0531(1000141001H910050388)FROM BEKKERSDAL MAIN RANK, LOAD, TURN LEFT INTO KHOMO-EA-HLABA STREET, TURN LEFT INTO PANYA-PANYA STREET, PROCEED TO THE NORTH WEST EXIT, TURN RIGHT INTO THE ROAD BETWEEN R28 & R558, THEN STRAIGHT AND TURN LEFT INTO R559. THEN STRAIGHT AND PASS A FOURWAY STOP, AND LEFT INTO LERATONG HOSPITAL MAIN TAXI RANK, DROP OFF AND LOAD. AND RETURN SAME ROUTE
- 7.1.1.2 BEKKERSDAL MAIN TAXI RANK KHOMO-EA-HLABA (Origin), VENTERSPOST AND TOWNSHIP PICK UP POINT NEXT TO POST OFFICE (Destination) - GPWRDMGWTS0532(1000141001H100050387)FROM BEKKERSDAL MAIN RANK, LOAD, TURN LEFT INTO KHOMO-EA-HLABA STREET, PROCEED STRAIGHT AND PASS THE R28, TURN RIGHT INTO A ROAD LEADING TO VENTERSPOST, PROCEED AND DROP OFF AT STOP SIGN, TURN RIGHT INTO VENTERSPOST PRIVATE ROAD, PROCEED AND ENTER VENTERSPOST TOWNSHIP TEMPORARY TAXI RANK NEXT TO POST OFFICE, DROP OFF AND LOAD. RETURN BACK THE SAME ROUTE
- 7.1.1.2 BEKKERSDAL MAIN TAXI RANK KHOMO-EA-HLABA (Origin), CARLETONVILLE MAIN TAXI RANK (Destination) -GPWRDMGWTS0535(10001410000M10050385)FROM BEKKERSDAL MAIN RANK, LOAD, TURN LEFT INTO KHOMO-EA-HLABA STREET, PROCEED AND TURN LEFT INTO R28, PROCEED TILL FOUR-WAY STOP (JHB-POTCH), TURN RIGHT INTO N12 WEST, PROCEED AND TURN RIGHT INTO R501, PROCEED UNTIL FOUR-WAY STOP, TURN RIGHT INTO ADNEW STREET, PROCEED OVER RAILWAY LINE INTO AGATE STREET, PROCEED ACROSS ANNAN ROAD, PROCEED INTO ONXY AVENUE, THEN TURN LEFT INTO CARLETONVILLE TAXI RANK, DROP OFF AND LOAD AND BACK THE SAME ROUTE
- 7.1.1.2 BEKKERSDAL MAIN TAXI RANK KHOMO-EA-HLABA (Origin), LEEUDOORN MINE TAXI RANK (Destination) -GPWRDMGWTS0533(1000141001GY00050382)FROM BEKKERSDAL MAIN RANK, LOAD, TURN LEFT INTO

KHOMO-EA-HLABA STREET, PROCEED AND TURN LEFT INTO R28, THEN TURN RIGHT INTO N12, TURN LEFT INTO PRIVATE ROAD PASSING GLENHARVIE, THEN TURN RIGHT INTO LEEUDORN MINE TAXI RANK, DROP OFF AND LOAD. AND RETURN SAME ROUTE

- 7.1.1.2 BEKKERSDAL MAIN TAXI RANK KHOMO-EA-HLABA (Origin), KLOOF MINE TAXI RANK (Destination) -GWRDMGWTS0536(1000141001GX00050384)FROM BEKKERSDAL MAIN RANK, LOAD, TURN LEFT INTO KHOMO-EA-HLABA STREET, PROCEED AND TURN LEFT INTO R28, TURN RIGHT INTO N12, THEN TURN LEFT INTO ROAD PASSING GLENHARVIE, THEN TURN LEFT INTO PRIVATE ROAD LEADING STRAIGHT TO KLOOF MINE TAXI RANK, DROP OFF AND LOAD AND RETURN BACK SAME ROUTE
- 7.1.1.3 BEKKERSDAL MAIN TAXI RANK KHOMO-EA-HLABA (Origin), LIBANON MINE TAXI RANK (Destination) -GPWRDMGWTS0534(1000141001GZ00050383)FROM BEKEKRSDAL MAIN RANK, LOAD, TURN LEFT INTO KHOMO-EA-HLABA STREET, PROCEED AND TURN LEFT INTO R28, TURN RIGHT INTO VANDERBIJL STREET, TURN LEFT AND PROCEED OVER RAILWAY LINE, TURN RIGHT INTO BRIDGES STREET, THEN PROCEED STRAIGHT TO LIBANON MINE TAXI RANK, DROP OFF AND LOAD RETURN USING SAME ROUTE BACK TO BEKKERSDAL
- 7.1.1.3 WESTONARIA MAIN TAXI RANK (DAVIES STREET) (Origin), WESTERN AREAS MINE MAIN TAXI RANK (Destination) - GPWRDMGWTS0508(1000141001GV00050381)FROM WESTONARIA DAVIES STREET RANK, LOAD, PROCEED INTO PRESIDENT STREET, PROCEED INTO VAN RIEBECK STREET, PROCEED INTO NEPTUNUS STREET, THEN TURN RIGHT INTO R28, PROCEED AND TURN LEFT INTO N12, THEN TURN RIGHT INTO A PRIVATE ROAD LEADING STRAIGHT TO WESTERN AREAS MINE TAXI RANK, DROP OFF AND LOAD AND RETURN THE SAME ROUTE.
- 7.1.1.3 BEKKERSDAL MAIN TAXI RANK KHOMO-EA-HLABA (Origin), POORTJIE MAIN TAXI RANK (Destination) -GPWRDMGWTS0516(1000141001H000050380)FROM BEKKERSDAL MAIN RANK KHOMO-EA-HLABA STREET, LOAD, TURN LEFT INTO R28, PROCEED PAST SIMUNYE SETTLEMENT, PROCEED PASS FOUR WAY STOP, PROCEED ALONG R28 TO ENGEN GARAGE, DROP OFF AND PICK UP, THEN PROCEED STRAIGHT ALONG A ROAD LEADING TO VEREENIGING THEN TURN LEFT INTO A ROAD LEADING TO POORTJIE TAXI RANK, DROP OFF AND LOAD AND RETURN THE SAME ROUTE.
- 7.1.1.3 BEKKERSDAL MAIN TAXI RANK KHOMO-EA-HLABA (Origin), LIBANON MINE TAXI RANK (Destination) -GPWRDMGWTS0513(1001H51001GZ00050376)FROM BEKEKRSDAL MAIN RANK, LOAD, TURN LEFT INTO KHOMO-EA-HLABA STREET, PROCEED TO R28 ROAD,TURN LEFT INTO R28, TURN RIGHT INTO VANDERBIJL STREET, TURN LEFT AND PROCEED OVER THE RAIL-WAY CROSSING,THEN TURN RIGHT AND LEFT THEN PROCEED STRAIGHT AND TURN RIGHT INTO BRIDGES STREET, PROCEED STRAIGHT TO LIBANON MINE TAXI RANK, DROP OFF AND LOAD RETURN USING SAME ROUTE BACK TO BEKKERSDAL
- 7.1.1.3 BEKKERSDAL MAIN TAXI RANK KHOMO-EA-HLABA (Origin), ELISBURG MINE TAXI RANK (Destination) -GPWRDMGWTS0518(1000141001GW00050379)FROM BEKKERSDAL MAIN RANK INTO KHOMO-EA-HLABA STREET, LOAD; PROCEED TO R28 ROAD, TURN LEFT INTO R28, THEN PROCEED STRAIGHT AND CROSS THE FOUR WAY STOP, DROP OFF AND PICK UP, THEN TURN RIGHT INTO A ROAD WHICH PASSES HILLSHAVEN, THEN TURN LEFT INTO A ROAD LEADING TOWARD THE MINE AND TURN LEFT INTO A PRIVATE MINE ROAD LEADING TO ELISBURG MINE RANK AND RETURN THE SAME ROUTE

 AOGPGP0110188 2) NS MBANJWA 7509086128082 5 not available New OL 6) 	 3) 34HUNTLEY STREET, BEKKERSDAL, WESTONAREA, 1779 GREATER WESTONARIA TRANSPORT SERVICES 5) 1 x 14 (Seating) Gazette Number: WR30 (18 Apr 2012)
7.1.) Proposed List of Routes	

- 7.1.1.) Minibus taxi-type service
- 7.1.1.1. BEKKERSDAL MAIN TAXI RANK KHOMO-EA-HLABA (Origin), POORTJIE MAIN TAXI RANK (Destination) -GPWRDMGWTS0516(1000141001H000050380)FROM BEKKERSDAL MAIN RANK KHOMO-EA-HLABA STREET, LOAD, TURN LEFT INTO R28, PROCEED PAST SIMUNYE SETTLEMENT, PROCEED PASS FOUR WAY STOP, PROCEED ALONG R28 TO ENGEN GARAGE, DROP OFF AND PICK UP, THEN PROCEED STRAIGHT ALONG A ROAD LEADING TO VEREENIGING THEN TURN LEFT INTO A ROAD LEADING TO POORTJIE TAXI RANK, DROP

OFF AND LOAD AND RETURN THE SAME ROUTE.

- 7.1.1.2. WESTONARIA MAIN TAXI RANK (DAVIES STREET) (Origin), WESTERN AREAS MINE MAIN TAXI RANK (Destination) - GPWRDMGWTS0508(1000141001GV00050381)FROM WESTONARIA DAVIES STREET RANK, LOAD, PROCEED INTO PRESIDENT STREET, PROCEED INTO VAN RIEBECK STREET, PROCEED INTO NEPTUNUS STREET, THEN TURN RIGHT INTO R28, PROCEED AND TURN LEFT INTO N12, THEN TURN RIGHT INTO A PRIVATE ROAD LEADING STRAIGHT TO WESTERN AREAS MINE TAXI RANK, DROP OFF AND LOAD AND RETURN THE SAME ROUTE.
- 7.1.1.3. BEKKERSDAL MAIN TAXI RANK KHOMO-EA-HLABA (Origin), LEEUDOORN MINE TAXI RANK (Destination) -GPWRDMGWTS0533(1000141001GY00050382)FROM BEKKERSDAL MAIN RANK, LOAD, TURN LEFT INTO KHOMO-EA-HLABA STREET, PROCEED AND TURN LEFT INTO R28, THEN TURN RIGHT INTO N12, TURN LEFT INTO PRIVATE ROAD PASSING GLENHARVIE, THEN TURN RIGHT INTO LEEUDORN MINE TAXI RANK, DROP OFF AND LOAD. AND RETURN SAME ROUTE
- 7.1.1.4. BEKKERSDAL MAIN TAXI RANK KHOMO-EA-HLABA (Origin), LIBANON MINE TAXI RANK (Destination) -GPWRDMGWTS0534(1000141001GZ00050383)FROM BEKEKRSDAL MAIN RANK, LOAD, TURN LEFT INTO KHOMO-EA-HLABA STREET, PROCEED AND TURN LEFT INTO R28, TURN RIGHT INTO VANDERBIJL STREET, TURN LEFT AND PROCEED OVER RAILWAY LINE, TURN RIGHT INTO BRIDGES STREET, THEN PROCEED STRAIGHT TO LIBANON MINE TAXI RANK, DROP OFF AND LOAD RETURN USING SAME ROUTE BACK TO BEKKERSDAL
- 7.1.1.5. BEKKERSDAL MAIN TAXI RANK KHOMO-EA-HLABA (Origin), KLOOF MINE TAXI RANK (Destination) -GWRDMGWTS0536(1000141001GX00050384)FROM BEKKERSDAL MAIN RANK, LOAD, TURN LEFT INTO KHOMO-EA-HLABA STREET, PROCEED AND TURN LEFT INTO R28, TURN RIGHT INTO N12, THEN TURN LEFT INTO ROAD PASSING GLENHARVIE, THEN TURN LEFT INTO PRIVATE ROAD LEADING STRAIGHT TO KLOOF MINE TAXI RANK, DROP OFF AND LOAD AND RETURN BACK SAME ROUTE
- 7.1.1.6. BEKKERSDAL MAIN TAXI RANK KHOMO-EA-HLABA (Origin), CARLETONVILLE MAIN TAXI RANK (Destination) -GPWRDMGWTS0535(10001410000M10050385)FROM BEKKERSDAL MAIN RANK, LOAD, TURN LEFT INTO KHOMO-EA-HLABA STREET, PROCEED AND TURN LEFT INTO R28, PROCEED TILL FOUR-WAY STOP (JHB-POTCH), TURN RIGHT INTO N12 WEST, PROCEED AND TURN RIGHT INTO R501, PROCEED UNTIL FOUR-WAY STOP, TURN RIGHT INTO ADNEW STREET, PROCEED OVER RAILWAY LINE INTO AGATE STREET, PROCEED ACROSS ANNAN ROAD, PROCEED INTO ONXY AVENUE, THEN TURN LEFT INTO CARLETONVILLE TAXI RANK, DROP OFF AND LOAD AND BACK THE SAME ROUTE
- 7.1.1.7. BEKKERSDAL MAIN TAXI RANK KHOMO-EA-HLABA (Origin), ELISBURG MINE TAXI RANK (Destination) -GPWRDMGWTS0537(1000141001GW00050386)FROM BEKKERSDAL MAIN RANK, LOAD, TURN LEFT INTO KHOMO-EA-HLABA STREET, PROCEED AND TURN LEFT INTO R28,TURN RIGHT INTO N12, PROCEED STRAIGHT UNTIL TURNING RIGHT INTO ROAD PASSING HILLSHAVEN, TURN LEFT INTO ROAD LEADING TO ELISBURG MINE TAXI RANK, DROP OFF AND LOAD AND RETURN BACK TO BEKKERSDAL PASS WESTONARIA
- 7.1.1.8. BEKKERSDAL MAIN TAXI RANK KHOMO-EA-HLABA (Origin), VENTERSPOST AND TOWNSHIP PICK UP POINT NEXT TO POST OFFICE (Destination) - GPWRDMGWTS0532(1000141001H100050387)FROM BEKKERSDAL MAIN RANK, LOAD, TURN LEFT INTO KHOMO-EA-HLABA STREET, PROCEED STRAIGHT AND PASS THE R28, TURN RIGHT INTO A ROAD LEADING TO VENTERSPOST, PROCEED AND DROP OFF AT STOP SIGN, TURN RIGHT INTO VENTERSPOST PRIVATE ROAD, PROCEED AND ENTER VENTERSPOST TOWNSHIP TEMPORARY TAXI RANK NEXT TO POST OFFICE, DROP OFF AND LOAD. RETURN BACK THE SAME ROUTE
- 7.1.1.9. BEKKERSDAL MAIN TAXI RANK KHOMO-EA-HLABA (Origin), LERATON HOSPITAL TAXI RANK (Destination) -GPWRDMGWTS0531(1000141001H910050388)FROM BEKKERSDAL MAIN RANK, LOAD, TURN LEFT INTO KHOMO-EA-HLABA STREET, TURN LEFT INTO PANYA-PANYA STREET, PROCEED TO THE NORTH WEST EXIT, TURN RIGHT INTO THE ROAD BETWEEN R28 & R558, THEN STRAIGHT AND TURN LEFT INTO R559. THEN STRAIGHT AND PASS A FOURWAY STOP, AND LEFT INTO LERATONG HOSPITAL MAIN TAXI RANK, DROP OFF AND LOAD. AND RETURN SAME ROUTE
- 7.1.1.1 BEKKERSDAL MAIN TAXI RANK KHOMO-EA-HLABA (Origin), COOKE 1, 2,3 & DOORNKOP MINE TAXI RANK (Destination) - GPWRDMGWTS0530(1000141001HA10050389)FROM BEKKERSDAL MAIN RANK, LOAD, TURN LEFT INTO KHOMO-EA-HLABA STREET, TURN LEFT INTO PANYA-PANYA STREET, THEN PROCEED TOWARDS THE 20

NORTH-WEST, EXIT INTO THE ROAD BETWEEN R28 & R559, THEN TURN RIGHT INTO COOKE 2 MINE RANK, DROP OFF AND LOAD, PROCEED TO COOKE 3 MINE RANK, DROP OFF AND LOAD, PROCEED TO COOKE 1 MINE RANK, DROP OFF AND LOAD, RETURN BACK TO R559, PROCEED AND TURN LEFT INTO R558, PROCEED AND RETURN THE SAME ROUTE TO BEKKERSDAL

- 7.1.1.1 BEKKERSDAL MAIN TAXI RANK KHOMO-EA-HLABA (Origin), LENASIA & BARA MAIN TAXI RANK (STATRADE ROUTE MALL) (Destination) - GPWRDMGWTS0521(1000141001H200050390)FROM BEKKERSDAL MAIN RANK, RIGHT INTO KHOMO-EA-HLABA STREET, LOAD, THEN TURN LEFT INTO R28, THEN TURN LEFT INTO N12 LEADING TO JOHANNESBURG, THEN TURN RIGHT INTO R558 LEADING TO LENASIA, THEN TURN LEFT AND PROCEED OVER THE RAILWAY CROSSING, PROCEED TO MAIN RANK TRADE ROUTE MALL, DROP OFF, THEN BACK TO N12 LEADING TO JOHANNESBURG, THEN TURN LEFT INTO OLD POTCHEFSTROOM ROAD, STRAIGHT, PASS PROTEA GARDENS MALL, DROP OFF, PROCEED TO MOROKA POLICE STATION, DROP OFF ALONG THE ROAD, PROCEED TO PIMVILLE, DROP OFF, PROCEED TO BARAGWANATH TAXI RANK, DROP OFF AND LOAD AND RETURN THE SAME ROUTE.
- 7.1.1.1 BEKKERSDAL MAIN TAXI RANK KHOMO-EA-HLABA (Origin), WESTERN AREAS MINE MAIN TAXI RANK (Destination) - GPWRDMGWTS0517(1000141001GV00050391)FROM BEKKERSDAL MAIN RANK KHOMO-EA-HLABA STREET, LOAD, TURN LEFT INTO R28 PROCEED, PROCEED PAST SIMUNYE SETTLEMENT, PROCEED TO FOUR WAY STOP, DROP OFF AND LOAD THEN TURN LEFT INTO N12, THEN TURN RIGHT INTO A PRIVATE ROAD LEADING STRAIGHT TO WESTERN AREAS MINE TAXI RANK, DROP OFF AND LOAD AND RETURN THE SAME ROUTE
- 7.1.1.1 BEKKERSDAL MAIN TAXI RANK KHOMO-EA-HLABA (Origin), WESTONARIA MAIN TAXI RANK (EDWARD STREET) (Destination) - GPWRDMGWTS0505(1000141001GU00050392)FROM BEKKERSDAL MAIN TAXI RANK, LOAD, TURN RIGHT INTO KHOMO-EA-HLABA STREET, PROCEED AND TURN LEFT INTO R28, PROCEED AND TURN RIGHT INTO VAN DER BEIJL STREET. DROP OFF AND PICK UP, PROCEED TO GRINAKER, DROP OFF AND PICK UP, THEN TURN LEFT TO RAILWAY CROSSING, THEN TURN RIGHT INTO INDUSTRIAL AREA INTO DARFCALL STREET, PROCEED AND TURN LEFT INTO EDWARD AVENUE, PROCEED AND TURN RIGHT INTO THE WESTONARIA EDWARD STREET TAXI RANK. DROP OFF AND LOAD.

RETURN THE SAM EROUTE

ALTERNATIVELY: FROM R28, DROP OFF AT REAKAGA ROAD, PROCEED AND TURN BACK INTO EDWARD STREET, PROCEED ON EDWARD AND DROP OFF ALONG THE ROAD, PROCEED UNTIL YOU EBTER THE WESTONARION EDWARD STREET TAXI RANK

- 7.1.1.1 WESTONARIA MAIN TAXI RANK (FORGES STREET) (Origin), RANDFONTEIN STATION MAIN TAXI RANK (Destination) - GPWRDMGWTS0501(1001GT1001G110050397)FROM WESTONARIA FORBES STREET MAIN TAXI RANK, LOAD, PROCEED INTO FORBES STREET, PROCEED INTO BOTHA STREET, PROCEED TO EDWARD STREET, PROCEED INTO R28, DROP-OFF AND LOAD NEXT TO SEGAETSHO ROAD, PROCEED TO NGQONYELA STREET, DROP -OFF AND PICK UP, PROCEED TO FOUR WAYS STOP, DROP OFF, PROCEED TO RANDFONTEIN MAIN REEF ROAD AND THEN TURN LEFT INTO TWEEDE STREET, TURN RIGHT INTO VILLAGE STREET, DROP OFF, PROCEED TO SUTHERLAND STREET, TURN RIGHT INTO RANDFONTEIN STATION MAIN TAXI RANK, DROP OFF AND LOAD. RETURN THE SAME ROUTE
- 7.1.1.1 BEKKERSDAL MAIN TAXI RANK KHOMO-EA-HLABA (Origin), MACHAENENG TAXI RANK (Destination) -GPWRDMGWTS0547(1000141001H800050395)FROM BEKKERSDAL TAXI RANK, LOAD, TURN LEFT INTO KHOMO-EA-HLABA STREET, PROCEED AND TURN LEFT INTO R28 TO VEREENIGING, PROCEED AND PASS THE JHB-POTCH FOUR-WAY STOP. PROCEED ON R28 AND TURN LEFT INTO GOLDEN HIGHWAY, AND TURN RIGHT INTO EVATON. COLLECT HAWKERS FROM THE FOLLOWING ADDRESS – 293 AVENDAL RD, 276 BATES ROAD, 293 WEST ROAD, 380 AVONDAL ROAD, 277 AVONDAL RD BACK THE SAME ROUTE
- 7.1.1.1 BEKKERSDAL MAIN TAXI RANK KHOMO-EA-HLABA (Origin), CARLETONVILLE MAIN TAXI RANK (Destination) -GPWRDMGWTS0529(10001410000M10050393)FROM BEKKERSDAL TAXI RANK ON KHOMO-EA-HLABA STREET, LOAD, TURN LEFT INTO R28, PROCEED PAST SIMUNYE SETTLEMENT UNTIL FOURWAY STOP (JOHANNESBURG-POTCHEFSTROOM). TURN RIGHT INTO N12 WEST, PROCEED AND TURN RIGHT INTO R501, PROCEED TO COROBRICK, DROP OFF, PROCEED TO EAST-DRIEFONTEIN ROAD, DROP OFF, PROCEED TO WEST-DRIEFONTEIN ROAD, DROP OFF, PROCEED TO FOURWAY STOP, TURN RIGHT INTO AGNEW ROAD, PROCEED OVER RAILWAY LINE INTO AGATE STREET, PROCEED PASS ANNAN ROAD, THEN TURN INTO ONXY AVENUE, AND THEN TURN LEFT INTO CARLETONVILLE TAXI RANK, DROP OFF AND LOAD AND BACK THE SAME ROUTE

- 7.1.1.1 BEKKERSDAL MAIN TAXI RANK KHOMO-EA-HLABA (Origin), JOHANNESBURG WANDERES MAIN RANK (Destination) - GPWRDMGWTS0524(1000141001H600050394)FROM BEKKERSDAL TAXI RANK, LOAD, PROCEED INTO KHOMO-EA-HLABA STREET, PROCEED PASS BEKKERSDAL WEST CLINIC UNTIL STOP SIGN, TURN RIGHT INTO R28. AT THE FOUR-WAY STOP, TURN LEFT INTO N12, PROCEED PASS ZUURBEKOM GARAGE, DROP OFF AND PICK UP, PROCEED TO LENZ N12 ROBOT, DROP OFF ALONG THE ROAD, PROCEED PASS THE SOWETO TURN-OFF, PROCEED ON N12, TURN LEFT INTO M2 EAST AND THEN TURN INTO RISSIK STREET. TURN RIGHT INTO BREE STREET AND THEN TURN LEFT INTO WANDERERS STREET, PROCEED AND ENTER WANDERES TAXI RANK. DROP OFF AND LOAD AND BACK THE SAME ROUTE.
- 7.1.1.1 BEKKERSDAL MAIN TAXI RANK KHOMO-EA-HLABA (Origin), RANDFONTEIN STATION MAIN TAXI RANK (Destination) - GPWRDMGWTS0525(1000141001G110050398)FROM KHOMO-EA-HLABA STREET, LOAD, TURN RIGHT INTO R28 TO RANDFONTEIN, PROCEED TO PELZVALLEY ROAD, DROP OFF AND PICK UP ALONG THE ROAD, PROCEED TO SEGAETSHO ROAD, DROP OFF AND PICK UP, PROCEED TO NGQONYELA STREET, DROP OFF AND PICK UP, PROCEED TO FOUR WAY STOP, DROP OFF, PROCEED TO RANDFONTEIN MAIN REEF ROAD, TURN LEFT INTO TWEEDE STREET, AND TURN RIGHT INTO VILLAGE STREET, DROP OFF, PROCEED TO SUTHERLAND STREET, TURN LEFT AND ENTER RANDFONTEIN STATION MAIN TAXI RANK, DROP OFF AND LOAD AND RETURN SAME ROUTE.
- 7.1.1.1 WESTONARIA MAIN TAXI RANK (DAVIES STREET) (Origin), LEEUDOORN MINE TAXI RANK (Destination) -GPWRDMGWTS0512(1000VO1001GY00050399)FROM WESTONARIA DAVIES STREET MAIN RANK, LOAD, TURN LEFT INTO PRESIDENT STEIN STREET, PROCEED AND TURN RIGHT INTO VAN BIEBEEK STREET, TURN RIGHT INTO JAN BLIGNAUT ROAD, PROCEED AND JOIN N12 LEADING TO POTCEFSTROOM, THEN TURN LEFT INTO A PRIVATE ROAD, DROP OFF AND LOAD, PROCEED PASS GLENHARVIE, THEN TURN RIGHT INTO A PRIVATE ROAD LEADING TO LEEUDORN MINE TAXI RANK, DROP OFF AND LOAD AND RETURN THE SAME ROUTE
- 7.1.1.2 WESTONARIA MAIN TAXI RANK (DAVIES STREET) (Origin), POORTJIE MAIN TAXI RANK (Destination) -GPWRDMGWTS0515(1000VO1001H000050400)FROM WESTONARIA DAVIES STREET RANK, LOAD, PROCEED INTO PRESIDENT STREET, PROCEED INTO NEPTUNUS STREET, THEN TURN RIGHT INTO R28, PROCEED PASS FOUR WAY STOP, ALONG R28 DROP OFF, PROCEED TO ENGEN GARAGE DROP OFF AND PICK UP, PROCEED TO JACHFONTEIN, DROP OFF AND PICK UP, PROCEED AND TURN LEFT INTO A ROAD LEADING TO POORTJIE MAIN RANK, DROP OFF AND LOAD AND RETURN THE SAME ROUTE
- 7.1.1.2 WESTONARIA MAIN TAXI RANK (DAVIES STREET) (Origin), ELISBURG MINE TAXI RANK (Destination) -GPWRDMGWTS0509(1000VO1001GW00050402)FROM WESTONARIA DAVIES STREET RANK, LOAD, PROCEED INTO PRESIDENT STREET, PROCEED INTO VAN RIEBEECK STREET, PROCEED INTO NEPTUNUS STREET, THEN TURN RIGHT INTO R28, PROCEED PASS FOUR WAY STOP, DROP OFF AND PICK UP ALONG R28, PROCEED INTO R28 ROAD LEADING TO VEREENIGING, THEN TURN RIGHT INTO A PRIVATE ROAD PASSING HILLSHAVEN, DROP OFF AND PICK UP, THEN PROCEED INTO D1520 ROAD, TURN LEFT INTO A PRIVATE ROAD LEADING TO ELISBURG MINE TAXI RANK. DROP OFF AND LOAD AND RETURN THE SAME ROUTE.
- 7.1.1.2 BEKKERSDAL MAIN TAXI RANK KHOMO-EA-HLABA (Origin), WESTERN AREAS MINE MAIN TAXI RANK (Destination) - GPWRDMGWTS0538(1000VO1001GV00050401)FROM BEKKERSDAL MAIN TAXI RANK, LOAD, TURN LEFT INTO KHOMO-EA-HLABA STREET, TURN LEFT INTO R28, PROCEED PAST SIMUNYE SETTLEMENT, TURN LEFT INTO N12, THEN TURN RIGHT INTO PRIVATE ROAD LEADING TO WESTERN AREAS MINE TAXI RANK, DROP OFF AND LOAD. AND RETURN THE SAME ROUTE
- 7.1.1.2 WESTONARIA MAIN TAXI RANK (DAVIES STREET) (Origin), LENASIA & BARA STATION MAIN TAXI RANK (TRADE ROUTE MALL) (Destination) - GPWRDMGWTS0522(1000VO1001H300050403)FROM WESTONARIA DAVIES STREET RANK, LOAD, PROCEED INTO PRESIDENT STREET, PROCEED INTO VAN RIEBEECK STREET, PROCEED INTO NEPUTUNUS STREET, TURN RIGHT INTO R28, THEN LEFT INTO N12, PROCEED TO ZUURBEKOM GARAGE, DROP OFF AND LOAD, PROCEED INTO R558, LEADING TO LENASIA, PROCEED OVER THE RAILWAY CROSSING, PROCEED TO TRADE ROUTE MALL MAIN RANK, DROP OFF BACK, RETURN BACK TO N12 LEADING TO JOHANNESBURG, THEN TURN LEFT INTO OLD POTCHEFSTROOM ROAD, PROCEED TO PROTEA GARDEN MALL, DROP OFF, PROCEED TO MOROKA POLICE STATION, DROP OFF ALONG THE ROAD, PROCEED TO PIMVILLE, DROP OFF ALONG THE ROAD, PROCEED TO BARAGWANATH TAXI RANK, DROP OFF AND LOAD.

AND RETURN THE SAME ROUTE

7.1.1.2 WESTONARIA MAIN TAXI RANK (DAVIES STREET) (Origin), KLOOF MINE TAXI RANK (Destination) -GPWRDMGWTS0510(1000VO1001GX00050404)FROM WESTONARIA DAVIES STREET TAXI RANK, LOAD, TURN LEFT INTO PRESIDENT STYN STREET, TURN RIGHT INTO VAN RIEBEECK STREET, TURN RIGHT INTO JAN BLIGNAUT STREET, THEN TURN RIGHT INTO N12 LEADING TO POTCHEFSTROOM, THEN TURN LEFT INTO A PRIVATE ROAD, DROP OFF AND PICK UP, TURN LEFT INTO BURNSKLOOF DRIVE, DROP OFF NEXT TO TOTAL GARAGE, PROCEED AND TURN LEFT INTO WATERKLOOF STREET, PROCEED PASS FOURWAY STOP, TURN RIGHT INTO BLOMSKLOOF DRIVE, PROCEED AND DROP OFF AND PICK UP AT SPAR, PROCEED AND TURN RIGHT INTO DE VILLIERSKLOOF STREET, DROP OFF, PROCEED AND TURN LEFT INTO PROTEA AVENUE, DROP OFF, TURN BACK AT PINE STREET AND RETURN ALONG PROTEA AVENUE, TURN LEFT INTO GLENHARVIE ROAD, PROCEED PASS KLOOF MINE MAIN OFFICES, PROCEED AND TURN LEFT NEXT TO THE KLOOF OLD POST OFFICES, PROCEED AND TURN RIGHT INTO THE MINE MAIN GATE, PROCEED INTO THE MINE TAXI RANK, DROP OFF AND LOAD.RETURN THE SAME ROUTE

- 7.1.1.2 WESTONARIA MAIN TAXI RANK (EDWARD STREET) (Origin), COOKE 3 MINE TAXI RANK (Destination) -GPWRDMGWTS0527(1001GU1001HB10050405)FROM WESTONARIA EDWARD STREET MAIN TAXI RANK, LOAD, TURN RIGHT FORBES STREET, PROCEED AND TURN LEFT INTO VAN REEBIEK STREET, TURN LEFT INTO NEPTUNUS STREET, TURN RIGHT INTO R28, TURN LEFT INTO N12, PROCEED PASS SIMUNYE EXT 4, TURN LEFT INTO COOK SECTION PRIVATE RD, PROCEED ACROSS RAILWAY LINE, PROCEED AND ENTER COOK 3 MINE TAXI RANK, DROP OFF AND LOAD. RETURN THE SAME ROUTE
- 7.1.1.2 WESTONARIA MAIN TAXI RANK (DAVIES STREET) (Origin), VENTERSPOST AND TOWNSHIP PICK UP POINT NEXT TO POST OFFICE (Destination) - GPWRDMGWTS0520(1001GU1001H100050406)FROM WESTONARIA FORBES RANK, LOAD, TURN LEFT INTO FORBES STREET, THEN LEFT INTO CONDRINGTON STREET, THEN RIGHT OVER THE RAILWAY CROSSING, PROCEED AND TURN LEFT INTO VANDERBIJL STREET, PROCEED STRAIGHT TO VENTERPOST MINE, DROP OFF AND LOAD, THEN PROCEED TO VENTERPOST TOWNSHIP, DROP OFF AND LOAD. AND RETURN THE SAME ROUTE.
- 7.1.1.2 WESTONARIA MAIN TAXI RANK (DAVIES STREET) (Origin), RANDFONTEIN STATION MAIN TAXI RANK (Destination) - GPWRDMGWTS0526(1001GT1001G110050407)FROM FORBES STREET TAXI RANK, LOAD, PROCEED INTO FORBES STREET, PROCEED INTO BOTHA STREET, PROCEED UP TO EDWARDS STREET, TURN RIGHT INTO R28, PROCEED TO PEZVALLEY ROAD, DROP OFF, PROCEED TO SEGAETSHO ROAD DROP OFF, PROCEED TO NGQONYELA STREET, DROP OFF, PROCEED TO FOUR-WAY STOP, DROP OFF, PROCEED TO MAIN REEF ROAD IN RANDFONTEIN, TURN LEFT INTO TWEEDE STREET, TURN RIGHT INTO VILLAGE STREET, DROP OFF, PROCEED TO SUTHERLAND STREET, TURN LEFT INTO RANDFONTEIN STATION TAXI RANK, DROP OFF AND LOAD AND RETURN THE SAME ROUTE.
- 7.1.1.2 BEKKERSDAL MAIN TAXI RANK KHOMO-EA-HLABA (Origin), LEEUDOORN MINE TAXI RANK (Destination) -GPWRDMGWTS0511(1001H51001GY00051613)FROM BEKKERSDAL MAIN TAXI RANK, LOAD, TURN RIGHT INTO KHOMO-EA-HLABA STREET, PROCEED TO R28 ROAD, TURN LEFT INTO R28, THEN TURN RIGHT INTO N12, LEADING TO POTCHEFSTROOM, THEN TURN LEFT INTO A PRIVATE ROAD, DROP OFF AND LOAD, PROCEED PASS GLENHARVIE, THEN TURN RIGHT INTO A PRIVATE ROAD LEADING TO LEEUDORN MINE TAXI RANK DROP OFF AND LOAD AND RETURN THE SAME ROUTE.
- 7.1.1.2 BEKKERSDAL MAIN TAXI RANK KHOMO-EA-HLABA (Origin), LIBANON MINE TAXI RANK (Destination) -GPWRDMGWTS0513(1001H51001GZ00050376)FROM BEKEKRSDAL MAIN RANK, LOAD, TURN LEFT INTO KHOMO-EA-HLABA STREET, PROCEED TO R28 ROAD,TURN LEFT INTO R28, TURN RIGHT INTO VANDERBIJL STREET, TURN LEFT AND PROCEED OVER THE RAIL-WAY CROSSING,THEN TURN RIGHT AND LEFT THEN PROCEED STRAIGHT AND TURN RIGHT INTO BRIDGES STREET, PROCEED STRAIGHT TO LIBANON MINE TAXI RANK, DROP OFF AND LOAD RETURN USING SAME ROUTE BACK TO BEKKERSDAL
- 7.1.1.3 WESTONARIA MAIN TAXI RANK (DAVIES STREET) (Origin), CARLETONVILLE MAIN TAXI RANK (Destination) -GPWRDMGWTS0528(1000VO10000M10051617)FROM DAVIES STREET TAXI RANK, LOAD, PROCEED INTO ALLEN STREET, TURN RIGHT INTO BOTHA STREET, TURN LEFT INTO LIBANON GOLD MINE PRIVATE ROAD, THEN TURN RIGHT INTO N12 (JOHANNESBURG-POTCHEFSTROOM ROAD), THEN TURN RIGHT INTO R501, PROCEED PASS COROBRICK, DROP OFF, PROCEED TO EAST-DRIEFONTEIN ROAD, DROP OFF, PROCEED TO WEST-DRIEFONTEIN ROAD, DROP OFF, PROCEED TO FOUR WAY STOP, TURN INTO AGNEW STREET, PROCEED OVER RAILWAY LINE INTO AGATE STREET,PROCEED PASS ANNAN ROAD, THEN TURN INTO ONYX AVENUE, THEN TURN LEFT INTO CARLETONVILLE TAXI RANK, DROP OFF AND LOAD. AND BACK SAME ROUTE.
- 7.1.1.3 WESTONARIA MAIN TAXI RANK (DAVIES STREET) (Origin), LIBANON MINE TAXI RANK (Destination) -GPWRDMGWTS0514(1000VO1001GZ00051614)FROM WESTONARIA DAVIES STREET TAXI RANK, LOAD, TURN LEFT INTO PRESIDENT STYN STREET, TURN RIGHT INTO BOTHA STREET WHICH JOINS BRIDGES STREET, THEN PROCEED STRAIGHT TO LIBANON MINE TAXI RANK. DROP OFF AND LOAD. AND RETURN THE SAME ROUTE

- 7.1.1.3 BEKKERSDAL MAIN TAXI RANK KHOMO-EA-HLABA (Origin), POORTJIE MAIN TAXI RANK (Destination) -GWRDMGWTS0539(1001H51001H000050377)FROM BEKKERSDAL KHOMO-EA-HLABA TAXI RANK, LOAD, TURN LEFT INTO KHOMO-EA-HLABA STREET, PROCEED AND TURN LEFT INTO R28, PROCEED PASS FOURWAY STOP (JHB-POTCH), PROCEED ON R28 AND ENTER POORTJIE MAIN TAXI RANK, DROP OFF AND LOAD AND BACK USING SAME ROUTE TO BEKKERSDAL VIA WESTONARIA
- 7.1.1.3 BEKKERSDAL MAIN TAXI RANK KHOMO-EA-HLABA (Origin), ELISBURG MINE TAXI RANK (Destination) -GPWRDMGWTS0518(1000141001GW00050379)FROM BEKKERSDAL MAIN RANK INTO KHOMO-EA-HLABA STREET, LOAD; PROCEED TO R28 ROAD, TURN LEFT INTO R28, THEN PROCEED STRAIGHT AND CROSS THE FOUR WAY STOP, DROP OFF AND PICK UP, THEN TURN RIGHT INTO A ROAD WHICH PASSES HILLSHAVEN, THEN TURN LEFT INTO A ROAD LEADING TOWARD THE MINE AND TURN LEFT INTO A PRIVATE MINE ROAD LEADING TO ELISBURG MINE RANK AND RETURN THE SAME ROUTE
- 7.1.1.3 BEKKERSDAL MAIN TAXI RANK KHOMO-EA-HLABA (Origin), KLOOF MINE TAXI RANK (Destination) -GPWRDMGWTS0519(1001H51001GX00050378)FROM BEKKERSDAL MAIN RANK INTO KHOMO-EA-HLABA STREET, LOAD, TURN LEFT INTO R28, PROCEED PAST SIMUNYE SETTLEMENT INTO FOURWAY STOP, THEN TURN RIGHT INTO N12, PROCEED TILL PROTEA, DROP OFF AND LOAD ALONG THE ROAD, PROCEED TILL LIBANON PRIVATE ROAD, DROP OFF AND PICK UP ALONG THE ROAD, PROCEED AND TURN LEFT INTO GLENHARVIE PRIVATE ROAD, PROCEED AND TURN LEFT INTO BARNSKLOOF DRIVE, DROP OFF AND PICK UP NEXT TO TOTAL GARAGE, PROCEED AND DROP OFF ALONG THE ROAD TILL STOP SIGN, THEN TURN LEFT INTO WATERSKLOOF STREET, PROCEED PASSING FOUR-WAY STOP, TURN RIGHT INTO BLOMSKLOOF STREET, DROP OFF AND PICK UP AT SPAR, PROCEED AND TURN RIGHT INTO BLOMSKLOOF STREET, DROP OFF AND PICK UP AT SPAR, PROCEED AND TURN RIGHT INTO DEVILIERS KLOOF STREET, DROP OFF AND PICK UP TILL T-JUNCTION, TURN LEFT INTO PROTEA STREET, PROCEED AND DROP OFF/PICK UP TILL PINE STREET AND RETURN THE SAME ROUTE, TURN LEFT INTO GLENHARVIE/KLOOF PRIVATE ROAD, PROCEED PASS KLOOF MINE OFFICES, DROP OFF AND PICK UP ALONG THE ROAD, PROCEED TO THREE WAY STOP AND TURN LEFT INTO KLOOF MINE TAXI RANK, DROP OFF AND LOAD AND BACK THE SAME ROUTE.

1) AOGPGP0110188 2) NS MBANJWA 7509086128082 7	3) 34HUNTLEY STREET, BEKKERSDAL, WESTONAREA, 1779 GREATER WESTONARIA TRANSPORT SERVICES
4) not available New OL 6)	5) 1 x 14 (Seating) Gazette Number: WR30 (18 Apr 2012)
-,	

- 7.1.) Proposed List of Routes
- 7.1.1.) Minibus taxi-type service
- 7.1.1.1. BEKKERSDAL MAIN TAXI RANK KHOMO-EA-HLABA (Origin), POORTJIE MAIN TAXI RANK (Destination) -GWRDMGWTS0539(1001H51001H000050377)FROM BEKKERSDAL KHOMO-EA-HLABA TAXI RANK, LOAD, TURN LEFT INTO KHOMO-EA-HLABA STREET, PROCEED AND TURN LEFT INTO R28, PROCEED PASS FOURWAY STOP (JHB-POTCH), PROCEED ON R28 AND ENTER POORTJIE MAIN TAXI RANK, DROP OFF AND LOAD AND BACK USING SAME ROUTE TO BEKKERSDAL VIA WESTONARIA
- 7.1.1.2. BEKKERSDAL MAIN TAXI RANK KHOMO-EA-HLABA (Origin), KLOOF MINE TAXI RANK (Destination) -GPWRDMGWTS0519(1001H51001GX00050378)FROM BEKKERSDAL MAIN RANK INTO KHOMO-EA-HLABA STREET, LOAD, TURN LEFT INTO R28, PROCEED PAST SIMUNYE SETTLEMENT INTO FOURWAY STOP, THEN TURN RIGHT INTO N12, PROCEED TILL PROTEA, DROP OFF AND LOAD ALONG THE ROAD, PROCEED TILL LIBANON PRIVATE ROAD, DROP OFF AND PICK UP ALONG THE ROAD, PROCEED AND TURN LEFT INTO GLENHARVIE PRIVATE ROAD, PROCEED AND TURN LEFT INTO BARNSKLOOF DRIVE, DROP OFF AND PICK UP NEXT TO TOTAL GARAGE, PROCEED AND DROP OFF ALONG THE ROAD TILL STOP SIGN, THEN TURN LEFT INTO WATERSKLOOF STREET, PROCEED PASSING FOUR-WAY STOP, TURN RIGHT INTO BLOMSKLOOF STREET, DROP OFF AND PICK UP AT SPAR, PROCEED AND TURN RIGHT INTO DEVILLIERS KLOOF STREET, DROP OFF AND PICK UP TILL T-JUNCTION, TURN LEFT INTO PROTEA STREET, PROCEED AND DROP OFF/PICK UP TILL PINE STREET AND RETURN THE SAME ROUTE, TURN LEFT INTO GLENHARVIE/KLOOF PRIVATE ROAD, PROCEED PASS KLOOF MINE OFFICES, DROP OFF AND PICK UP ALONG THE ROAD, PROCEED TO THREE WAY STOP AND TURN LEFT INTO KLOOF MINE TAXI RANK, DROP OFF AND LOAD AND BACK THE SAME ROUTE.
- 7.1.1.3. BEKKERSDAL MAIN TAXI RANK KHOMO-EA-HLABA (Origin), LEEUDOORN MINE TAXI RANK (Destination) -GPWRDMGWTS0511(1001H51001GY00051613)FROM BEKKERSDAL MAIN TAXI RANK, LOAD, TURN RIGHT INTO KHOMO-EA-HLABA STREET, PROCEED TO R28 ROAD, TURN LEFT INTO R28, THEN TURN RIGHT INTO N12,

LEADING TO POTCHEFSTROOM, THEN TURN LEFT INTO A PRIVATE ROAD, DROP OFF AND LOAD, PROCEED PASS GLENHARVIE, THEN TURN RIGHT INTO A PRIVATE ROAD LEADING TO LEEUDORN MINE TAXI RANK DROP OFF AND LOAD AND RETURN THE SAME ROUTE.

- 7.1.1.4. WESTONARIA MAIN TAXI RANK (DAVIES STREET) (Origin), LIBANON MINE TAXI RANK (Destination) -GPWRDMGWTS0514(1000VO1001GZ00051614)FROM WESTONARIA DAVIES STREET TAXI RANK, LOAD, TURN LEFT INTO PRESIDENT STYN STREET, TURN RIGHT INTO BOTHA STREET WHICH JOINS BRIDGES STREET, THEN PROCEED STRAIGHT TO LIBANON MINE TAXI RANK. DROP OFF AND LOAD. AND RETURN THE SAME ROUTE
- 7.1.1.5. WESTONARIA MAIN TAXI RANK (DAVIES STREET) (Origin), CARLETONVILLE MAIN TAXI RANK (Destination) -GPWRDMGWTS0528(1000VO10000M10051617)FROM DAVIES STREET TAXI RANK, LOAD, PROCEED INTO ALLEN STREET, TURN RIGHT INTO BOTHA STREET, TURN LEFT INTO LIBANON GOLD MINE PRIVATE ROAD, THEN TURN RIGHT INTO N12 (JOHANNESBURG-POTCHEFSTROOM ROAD), THEN TURN RIGHT INTO R501, PROCEED PASS COROBRICK, DROP OFF, PROCEED TO EAST-DRIEFONTEIN ROAD, DROP OFF, PROCEED TO WEST-DRIEFONTEIN ROAD, DROP OFF, PROCEED TO FOUR WAY STOP, TURN INTO AGNEW STREET, PROCEED OVER RAILWAY LINE INTO AGATE STREET, PROCEED PASS ANNAN ROAD, THEN TURN INTO ONYX AVENUE, THEN TURN LEFT INTO CARLETONVILLE TAXI RANK, DROP OFF AND LOAD. AND BACK SAME ROUTE.
- 7.1.1.6. WESTONARIA MAIN TAXI RANK (DAVIES STREET) (Origin), VENTERSPOST AND TOWNSHIP PICK UP POINT NEXT TO POST OFFICE (Destination) - GPWRDMGWTS0520(1001GU1001H100050406)FROM WESTONARIA FORBES RANK, LOAD, TURN LEFT INTO FORBES STREET, THEN LEFT INTO CONDRINGTON STREET, THEN RIGHT OVER THE RAILWAY CROSSING, PROCEED AND TURN LEFT INTO VANDERBIJL STREET, PROCEED STRAIGHT TO VENTERPOST MINE, DROP OFF AND LOAD, THEN PROCEED TO VENTERPOST TOWNSHIP, DROP OFF AND LOAD. AND RETURN THE SAME ROUTE.
- 7.1.1.7. WESTONARIA MAIN TAXI RANK (DAVIES STREET) (Origin), RANDFONTEIN STATION MAIN TAXI RANK (Destination) - GPWRDMGWTS0526(1001GT1001G110050407)FROM FORBES STREET TAXI RANK, LOAD, PROCEED INTO FORBES STREET, PROCEED INTO BOTHA STREET, PROCEED UP TO EDWARDS STREET, TURN RIGHT INTO R28, PROCEED TO PEZVALLEY ROAD, DROP OFF, PROCEED TO SEGAETSHO ROAD DROP OFF, PROCEED TO NGQONYELA STREET, DROP OFF, PROCEED TO FOUR-WAY STOP, DROP OFF, PROCEED TO MAIN REEF ROAD IN RANDFONTEIN, TURN LEFT INTO TWEEDE STREET, TURN RIGHT INTO VILLAGE STREET, DROP OFF, PROCEED TO SUTHERLAND STREET, TURN LEFT INTO RANDFONTEIN STATION TAXI RANK, DROP OFF AND LOAD AND RETURN THE SAME ROUTE.
- 7.1.1.8. WESTONARIA MAIN TAXI RANK (DAVIES STREET) (Origin), KLOOF MINE TAXI RANK (Destination) -GPWRDMGWTS0510(1000VO1001GX00050404)FROM WESTONARIA DAVIES STREET TAXI RANK, LOAD, TURN LEFT INTO PRESIDENT STYN STREET, TURN RIGHT INTO VAN RIEBEECK STREET, TURN RIGHT INTO JAN BLIGNAUT STREET, THEN TURN RIGHT INTO N12 LEADING TO POTCHEFSTROOM, THEN TURN LEFT INTO A PRIVATE ROAD, DROP OFF AND PICK UP, TURN LEFT INTO BURNSKLOOF DRIVE, DROP OFF NEXT TO TOTAL GARAGE, PROCEED AND TURN LEFT INTO WATERKLOOF STREET, PROCEED PASS FOURWAY STOP, TURN RIGHT INTO BLOMSKLOOF DRIVE, PROCEED AND DROP OFF, AND PICK UP AT SPAR, PROCEED AND TURN RIGHT INTO DE VILLIERSKLOOF STREET, DROP OFF, PROCEED AND TURN LEFT INTO PROTEA AVENUE, DROP OFF, TURN BACK AT PINE STREET AND RETURN ALONG PROTEA AVENUE, TURN LEFT INTO GLENHARVIE ROAD, PROCEED PASS KLOOF MINE MAIN OFFICES, PROCEED AND TURN LEFT NEXT TO THE KLOOF OLD POST OFFICES, PROCEED AND TURN RIGHT INTO THE MINE MAIN GATE, PROCEED INTO THE MINE TAXI RANK, DROP OFF AND LOAD.RETURN THE SAME ROUTE
- 7.1.1.9. WESTONARIA MAIN TAXI RANK (EDWARD STREET) (Origin), COOKE 3 MINE TAXI RANK (Destination) -GPWRDMGWTS0527(1001GU1001HB10050405)FROM WESTONARIA EDWARD STREET MAIN TAXI RANK, LOAD, TURN RIGHT FORBES STREET, PROCEED AND TURN LEFT INTO VAN REEBIEK STREET, TURN LEFT INTO NEPTUNUS STREET, TURN RIGHT INTO R28, TURN LEFT INTO N12, PROCEED PASS SIMUNYE EXT 4, TURN LEFT INTO COOK SECTION PRIVATE RD, PROCEED ACROSS RAILWAY LINE, PROCEED AND ENTER COOK 3 MINE TAXI RANK, DROP OFF AND LOAD. RETURN THE SAME ROUTE
- 7.1.1.1 WESTONARIA MAIN TAXI RANK (DAVIES STREET) (Origin), POORTJIE MAIN TAXI RANK (Destination) -GPWRDMGWTS0515(1000VO1001H000050400)FROM WESTONARIA DAVIES STREET RANK, LOAD, PROCEED INTO PRESIDENT STREET, PROCEED INTO NEPTUNUS STREET, THEN TURN RIGHT INTO R28, PROCEED PASS FOUR WAY STOP, ALONG R28 DROP OFF, PROCEED TO ENGEN GARAGE DROP OFF AND PICK UP, PROCEED TO JACHFONTEIN, DROP OFF AND PICK UP, PROCEED AND TURN LEFT INTO A ROAD LEADING TO POORTJIE MAIN RANK, DROP OFF AND LOAD AND RETURN THE SAME ROUTE

- 7.1.1.1 BEKKERSDAL MAIN TAXI RANK KHOMO-EA-HLABA (Origin), WESTERN AREAS MINE MAIN TAXI RANK (Destination) GPWRDMGWTS0538(1000VO1001GV00050401)FROM BEKKERSDAL MAIN TAXI RANK, LOAD, TURN LEFT INTO KHOMO-EA-HLABA STREET, TURN LEFT INTO R28, PROCEED PAST SIMUNYE SETTLEMENT, TURN LEFT INTO N12. THEN TURN RIGHT INTO PRIVATE ROAD LEADING TO WESTERN AREAS MINE TAXI RANK. DROP OFF AND LOAD. AND RETURN THE SAME ROUTE
- 7.1.1.1 WESTONARIA MAIN TAXI RANK (DAVIES STREET) (Origin), ELISBURG MINE TAXI RANK (Destination) -GPWRDMGWTS0509(1000VO1001GW00050402)FROM WESTONARIA DAVIES STREET RANK, LOAD, PROCEED INTO PRESIDENT STREET, PROCEED INTO VAN RIEBEECK STREET, PROCEED INTO NEPTUNUS STREET, THEN TURN RIGHT INTO R28, PROCEED PASS FOUR WAY STOP, DROP OFF AND PICK UP ALONG R28, PROCEED INTO R28 ROAD LEADING TO VEREENIGING, THEN TURN RIGHT INTO A PRIVATE ROAD PASSING HILLSHAVEN, DROP OFF AND PICK UP, THEN PROCEED INTO D1520 ROAD, TURN LEFT INTO A PRIVATE ROAD LEADING TO ELISBURG MINE TAXI RANK. DROP OFF AND LOAD AND RETURN THE SAME ROUTE.
- 7.1.1.1 WESTONARIA MAIN TAXI RANK (DAVIES STREET) (Origin), LENASIA & BARA STATION MAIN TAXI RANK (TRADE ROUTE MALL) (Destination) - GPWRDMGWTS0522(1000VO1001H300050403)FROM WESTONARIA DAVIES STREET RANK, LOAD, PROCEED INTO PRESIDENT STREET, PROCEED INTO VAN RIEBEECK STREET, PROCEED INTO NEPUTUNUS STREET, TURN RIGHT INTO R28, THEN LEFT INTO N12, PROCEED TO ZUURBEKOM GARAGE, DROP OFF AND LOAD, PROCEED INTO R558, LEADING TO LENASIA, PROCEED OVER THE RAILWAY CROSSING, PROCEED TO TRADE ROUTE MALL MAIN RANK, DROP OFF BACK, RETURN BACK TO N12 LEADING TO JOHANNESBURG, THEN TURN LEFT INTO OLD POTCHEFSTROOM ROAD, PROCEED TO PROTEA GARDEN MALL, DROP OFF, PROCEED TO MOROKA POLICE STATION, DROP OFF ALONG THE ROAD, PROCEED TO PIMVILLE, DROP OFF ALONG THE ROAD, PROCEED TO BARAGWANATH TAXI RANK, DROP OFF ANDIOAD

AND RETURN THE SAME ROUTE

- 7.1.1.1 BEKKERSDAL MAIN TAXI RANK KHOMO-EA-HLABA (Origin), RANDFONTEIN STATION MAIN TAXI RANK (Destination) - GPWRDMGWTS0525(1000141001G110050398)FROM KHOMO-EA-HLABA STREET, LOAD, TURN RIGHT INTO R28 TO RANDFONTEIN, PROCEED TO PELZVALLEY ROAD, DROP OFF AND PICK UP ALONG THE ROAD, PROCEED TO SEGAETSHO ROAD, DROP OFF AND PICK UP, PROCEED TO NGQONYELA STREET, DROP OFF AND PICK UP, PROCEED TO FOUR WAY STOP, DROP OFF, PROCEED TO RANDFONTEIN MAIN REEF ROAD, TURN LEFT INTO TWEEDE STREET, AND TURN RIGHT INTO VILLAGE STREET, DROP OFF, PROCEED TO SUTHERLAND STREET, TURN LEFT AND ENTER RANDFONTEIN STATION MAIN TAXI RANK, DROP OFF AND LOAD AND RETURN SAME ROUTE.
- 7.1.1.1 WESTONARIA MAIN TAXI RANK (DAVIES STREET) (Origin), LEEUDOORN MINE TAXI RANK (Destination) -GPWRDMGWTS0512(1000VO1001GY00050399)FROM WESTONARIA DAVIES STREET MAIN RANK, LOÁD, TURN LEFT INTO PRESIDENT STEIN STREET, PROCEED AND TURN RIGHT INTO VAN BIEBEEK STREET, TURN RIGHT INTO JAN BLIGNAUT ROAD, PROCEED AND JOIN N12 LEADING TO POTCEFSTROOM, THEN TURN LEFT INTO A PRIVATE ROAD, DROP OFF AND LOAD, PROCEED PASS GLENHARVIE, THEN TURN RIGHT INTO A PRIVATE ROAD LEADING TO LEEUDORN MINE TAXI RANK, DROP OFF AND LOAD AND RETURN THE SAME ROUTE
- 7.1.1.1 BEKKERSDAL MAIN TAXI RANK KHOMO-EA-HLABA (Origin), MACHAENENG TAXI RANK (Destination) -GPWRDMGWTS0547(1000141001H800050395)FROM BEKKERSDAL TAXI RANK, LOAD, TURN LEFT INTO KHOMO-EA-HLABA STREET, PROCEED AND TURN LEFT INTO R28 TO VEREENIGING, PROCEED AND PASS THE JHB-POTCH FOUR-WAY STOP. PROCEED ON R28 AND TURN LEFT INTO GOLDEN HIGHWAY, AND TURN RIGHT INTO EVATON. COLLECT HAWKERS FROM THE FOLLOWING ADDRESS - 293 AVENDAL RD, 276 BATES ROAD, 293 WEST ROAD, 380 AVONDAL ROAD, 277 AVONDAL RD BACK THE SAME ROUTE
- 7.1.1.1 WESTONARIA MAIN TAXI RANK (FORGES STREET) (Origin), RANDFONTEIN STATION MAIN TAXI RANK (Destination) - GPWRDMGWTS0501(1001GT1001G110050397)FROM WESTONARIA FORBES STREET MAIN TAXI RANK, LOAD, PROCEED INTO FORBES STREET, PROCEED INTO BOTHA STREET, PROCEED TO EDWARD STREET, PROCEED INTO R28, DROP-OFF AND LOAD NEXT TO SEGAETSHO ROAD, PROCEED TO NGQONYELA STREET, DROP -OFF AND PICK UP, PROCEED TO FOUR WAYS STOP, DROP OFF, PROCEED TO RANDFONTEIN MAIN REEF ROAD AND THEN TURN LEFT INTO TWEEDE STREET, TURN RIGHT INTO VILLAGE STREET, DROP OFF, PROCEED TO SUTHERLAND STREET, TURN RIGHT INTO RANDFONTEIN STATION MAIN TAXI RANK, DROP OFF AND LOAD. RETURN THE SAME ROUTE
- 7.1.1.1 BEKKERSDAL MAIN TAXI RANK KHOMO-EA-HLABA (Origin), CARLETONVILLE MAIN TAXI RANK (Destination) -GPWRDMGWTS0529(10001410000M10050393)FROM BEKKERSDAL TAXI RANK ON KHOMO-EA-HLABA STREET, LOAD, TURN LEFT INTO R28, PROCEED PAST SIMUNYE SETTLEMENT UNTIL FOURWAY STOP (JOHANNESBURG-POTCHEFSTROOM). TURN RIGHT INTO N12 WEST, PROCEED AND TURN RIGHT INTO R501,

PROCEED TO COROBRICK, DROP OFF, PROCEED TO EAST-DRIEFONTEIN ROAD, DROP OFF, PROCEED TO WEST-DRIEFONTEIN ROAD, DROP OFF, PROCEED TO FOURWAY STOP, TURN RIGHT INTO AGNEW ROAD, PROCEED OVER RAILWAY LINE INTO AGATE STREET, PROCEED PASS ANNAN ROAD, THEN TURN INTO ONXY AVENUE, AND THEN TURN LEFT INTO CARLETONVILLE TAXI RANK, DROP OFF AND LOAD AND BACK THE SAME ROUTE

- 7.1.1.1 BEKKERSDAL MAIN TAXI RANK KHOMO-EA-HLABA (Origin), JOHANNESBURG WANDERES MAIN RANK (Destination) - GPWRDMGWTS0524(1000141001H600050394)FROM BEKKERSDAL TAXI RANK, LOAD, PROCEED INTO KHOMO-EA-HLABA STREET, PROCEED PASS BEKKERSDAL WEST CLINIC UNTIL STOP SIGN, TURN RIGHT INTO R28. AT THE FOUR-WAY STOP, TURN LEFT INTO N12, PROCEED PASS ZUURBEKOM GARAGE, DROP OFF AND PICK UP, PROCEED TO LENZ N12 ROBOT, DROP OFF ALONG THE ROAD, PROCEED PASS THE SOWETO TURN-OFF, PROCEED ON N12, TURN LEFT INTO M2 EAST AND THEN TURN INTO RISSIK STREET. TURN RIGHT INTO BREE STREET AND THEN TURN LEFT INTO WANDERERS STREET, PROCEED AND ENTER WANDERES TAXI RANK. DROP OFF AND LOAD AND BACK THE SAME ROUTE.
- 7.1.1.2 BEKKERSDAL MAIN TAXI RANK KHOMO-EA-HLABA (Origin), WESTERN AREAS MINE MAIN TAXI RANK (Destination) - GPWRDMGWTS0517(1000141001GV00050391)FROM BEKKERSDAL MAIN RANK KHOMO-EA-HLABA STREET, LOAD, TURN LEFT INTO R28 PROCEED, PROCEED PAST SIMUNYE SETTLEMENT, PROCEED TO FOUR WAY STOP, DROP OFF AND LOAD THEN TURN LEFT INTO N12, THEN TURN RIGHT INTO A PRIVATE ROAD LEADING STRAIGHT TO WESTERN AREAS MINE TAXI RANK, DROP OFF AND LOAD AND RETURN THE SAME ROUTE
- 7.1.1.2 BEKKERSDAL MAIN TAXI RANK KHOMO-EA-HLABA (Origin), WESTONARIA MAIN TAXI RANK (EDWARD STREET) (Destination) - GPWRDMGWTS0505(1000141001GU00050392)FROM BEKKERSDAL MAIN TAXI RANK, LOAD, TURN RIGHT INTO KHOMO-EA-HLABA STREET, PROCEED AND TURN LEFT INTO R28, PROCEED AND TURN RIGHT INTO VAN DER BEIJL STREET. DROP OFF AND PICK UP, PROCEED TO GRINAKER, DROP OFF AND PICK UP, THEN TURN LEFT TO RAILWAY CROSSING, THEN TURN RIGHT INTO INDUSTRIAL AREA INTO DARFCALL STREET, PROCEED AND TURN LEFT INTO EDWARD AVENUE, PROCEED AND TURN RIGHT INTO THE WESTONARIA EDWARD STREET TAXI RANK. DROP OFF AND LOAD.

RETURN THE SAM EROUTE

ALTERNATIVELY: FROM R28, DROP OFF AT REAKAGA ROAD, PROCEED AND TURN BACK INTO EDWARD STREET, PROCEED ON EDWARD AND DROP OFF ALONG THE ROAD, PROCEED UNTIL YOU EBTER THE WESTONARION EDWARD STREET TAXI RANK

- 7.1.1.2 BEKKERSDAL MAIN TAXI RANK KHOMO-EA-HLABA (Origin), COOKE 1, 2,3 & DOORNKOP MINE TAXI RANK (Destination) - GPWRDMGWTS0530(1000141001HA10050389)FROM BEKKERSDAL MAIN RANK, LOAD, TURN LEFT INTO KHOMO-EA-HLABA STREET, TURN LEFT INTO PANYA-PANYA STREET, THEN PROCEED TOWARDS THE NORTH-WEST, EXIT INTO THE ROAD BETWEEN R28 & R559, THEN TURN RIGHT INTO COOKE 2 MINE RANK, DROP OFF AND LOAD, PROCEED TO COOKE 3 MINE RANK, DROP OFF AND LOAD,PROCEED TO COOKE 1 MINE RANK, DROP OFF AND LOAD,RETURN BACK TO R559, PROCEED AND TURN LEFT INTO R558, PROCEED AND RETURN THE SAME ROUTE TO BEKKERSDAL
- 7.1.1.2 BEKKERSDAL MAIN TAXI RANK KHOMO-EA-HLABA (Origin), LENASIA & BARA MAIN TAXI RANK (STATRADE ROUTE MALL) (Destination) - GPWRDMGWTS0521(1000141001H200050390)FROM BEKKERSDAL MAIN RANK, RIGHT INTO KHOMO-EA-HLABA STREET, LOAD, THEN TURN LEFT INTO R28, THEN TURN LEFT INTO N12 LEADING TO JOHANNESBURG, THEN TURN RIGHT INTO R558 LEADING TO LENASIA, THEN TURN LEFT AND PROCEED OVER THE RAILWAY CROSSING, PROCEED TO MAIN RANK TRADE ROUTE MALL, DROP OFF, THEN BACK TO N12 LEADING TO JOHANNESBURG, THEN TURN LEFT INTO OLD POTCHEFSTROOM ROAD, STRAIGHT, PASS PROTEA GARDENS MALL, DROP OFF, PROCEED TO MOROKA POLICE STATION, DROP OFF ALONG THE ROAD, PROCEED TO PIMVILLE, DROP OFF, PROCEED TO BARAGWANATH TAXI RANK, DROP OFF AND LOAD AND RETURN THE SAME ROUTE.
- 7.1.1.2 BEKKERSDAL MAIN TAXI RANK KHOMO-EA-HLABA (Origin), VENTERSPOST AND TOWNSHIP PICK UP POINT NEXT TO POST OFFICE (Destination) - GPWRDMGWTS0532(1000141001H100050387)FROM BEKKERSDAL MAIN RANK, LOAD, TURN LEFT INTO KHOMO-EA-HLABA STREET, PROCEED STRAIGHT AND PASS THE R28, TURN RIGHT INTO A ROAD LEADING TO VENTERSPOST, PROCEED AND DROP OFF AT STOP SIGN, TURN RIGHT INTO VENTERSPOST PRIVATE ROAD, PROCEED AND ENTER VENTERSPOST TOWNSHIP TEMPORARY TAXI RANK NEXT TO POST OFFICE, DROP OFF AND LOAD. RETURN BACK THE SAME ROUTE

- 7.1.1.2 BEKKERSDAL MAIN TAXI RANK KHOMO-EA-HLABA (Origin), LERATON HOSPITAL TAXI RANK (Destination) -GPWRDMGWTS0531(1000141001H910050388)FROM BEKKERSDAL MAIN RANK, LOAD, TURN LEFT INTO KHOMO-EA-HLABA STREET, TURN LEFT INTO PANYA-PANYA STREET, PROCEED TO THE NORTH WEST EXIT, TURN RIGHT INTO THE ROAD BETWEEN R28 & R558, THEN STRAIGHT AND TURN LEFT INTO R559. THEN STRAIGHT AND PASS A FOURWAY STOP, AND LEFT INTO LERATONG HOSPITAL MAIN TAXI RANK, DROP OFF AND LOAD. AND RETURN SAME ROUTE
- 7.1.1.2 BEKKERSDAL MAIN TAXI RANK KHOMO-EA-HLABA (Origin), CARLETONVILLE MAIN TAXI RANK (Destination) -GPWRDMGWTS0535(10001410000M10050385)FROM BEKKERSDAL MAIN RANK, LOAD, TURN LEFT INTO KHOMO-EA-HLABA STREET, PROCEED AND TURN LEFT INTO R28, PROCEED TILL FOUR-WAY STOP (JHB-POTCH), TURN RIGHT INTO N12 WEST, PROCEED AND TURN RIGHT INTO R501, PROCEED UNTIL FOUR-WAY STOP, TURN RIGHT INTO ADNEW STREET, PROCEED OVER RAILWAY LINE INTO AGATE STREET, PROCEED ACROSS ANNAN ROAD, PROCEED INTO ONXY AVENUE, THEN TURN LEFT INTO CARLETONVILLE TAXI RANK, DROP OFF AND LOAD AND BACK THE SAME ROUTE
- 7.1.1.2 BEKKERSDAL MAIN TAXI RANK KHOMO-EA-HLABA (Origin), ELISBURG MINE TAXI RANK (Destination) -GPWRDMGWTS0537(1000141001GW00050386)FROM BEKKERSDAL MAIN RANK, LOAD, TURN LEFT INTO KHOMO-EA-HLABA STREET, PROCEED AND TURN LEFT INTO R28,TURN RIGHT INTO N12, PROCEED STRAIGHT UNTIL TURNING RIGHT INTO ROAD PASSING HILLSHAVEN, TURN LEFT INTO ROAD LEADING TO ELISBURG MINE TAXI RANK, DROP OFF AND LOAD AND RETURN BACK TO BEKKERSDAL PASS WESTONARIA
- 7.1.1.2 BEKKERSDAL MAIN TAXI RANK KHOMO-EA-HLABA (Origin), LIBANON MINE TAXI RANK (Destination) -GPWRDMGWTS0534(1000141001GZ00050383)FROM BEKEKRSDAL MAIN RANK, LOAD, TURN LEFT INTO KHOMO-EA-HLABA STREET, PROCEED AND TURN LEFT INTO R28, TURN RIGHT INTO VANDERBIJL STREET, TURN LEFT AND PROCEED OVER RAILWAY LINE, TURN RIGHT INTO BRIDGES STREET, THEN PROCEED STRAIGHT TO LIBANON MINE TAXI RANK, DROP OFF AND LOAD RETURN USING SAME ROUTE BACK TO BEKKERSDAL
- 7.1.1.2 BEKKERSDAL MAIN TAXI RANK KHOMO-EA-HLABA (Origin), KLOOF MINE TAXI RANK (Destination) -GWRDMGWTS0536(1000141001GX00050384)FROM BEKKERSDAL MAIN RANK, LOAD, TURN LEFT INTO KHOMO-EA-HLABA STREET, PROCEED AND TURN LEFT INTO R28, TURN RIGHT INTO N12, THEN TURN LEFT INTO ROAD PASSING GLENHARVIE, THEN TURN LEFT INTO PRIVATE ROAD LEADING STRAIGHT TO KLOOF MINE TAXI RANK, DROP OFF AND LOAD AND RETURN BACK SAME ROUTE
- 7.1.1.3 WESTONARIA MAIN TAXI RANK (DAVIES STREET) (Origin), WESTERN AREAS MINE MAIN TAXI RANK (Destination) - GPWRDMGWTS0508(1000141001GV00050381)FROM WESTONARIA DAVIES STREET RANK, LOAD, PROCEED INTO PRESIDENT STREET, PROCEED INTO VAN RIEBECK STREET, PROCEED INTO NEPTUNUS STREET, THEN TURN RIGHT INTO R28, PROCEED AND TURN LEFT INTO N12, THEN TURN RIGHT INTO A PRIVATE ROAD LEADING STRAIGHT TO WESTERN AREAS MINE TAXI RANK, DROP OFF AND LOAD AND RETURN THE SAME ROUTE.
- 7.1.1.3 BEKKERSDAL MAIN TAXI RANK KHOMO-EA-HLABA (Origin), LEEUDOORN MINE TAXI RANK (Destination) -GPWRDMGWTS0533(1000141001GY00050382)FROM BEKKERSDAL MAIN RANK, LOAD, TURN LEFT INTO KHOMO-EA-HLABA STREET, PROCEED AND TURN LEFT INTO R28, THEN TURN RIGHT INTO N12, TURN LEFT INTO PRIVATE ROAD PASSING GLENHARVIE, THEN TURN RIGHT INTO LEEUDORN MINE TAXI RANK, DROP OFF AND LOAD. AND RETURN SAME ROUTE
- 7.1.1.3 BEKKERSDAL MAIN TAXI RANK KHOMO-EA-HLABA (Origin), LIBANON MINE TAXI RANK (Destination) -GPWRDMGWTS0513(1001H51001GZ00050376)FROM BEKEKRSDAL MAIN RANK, LOAD, TURN LEFT INTO KHOMO-EA-HLABA STREET, PROCEED TO R28 ROAD,TURN LEFT INTO R28, TURN RIGHT INTO VANDERBIJL STREET, TURN LEFT AND PROCEED OVER THE RAIL-WAY CROSSING,THEN TURN RIGHT AND LEFT THEN PROCEED STRAIGHT AND TURN RIGHT INTO BRIDGES STREET, PROCEED STRAIGHT TO LIBANON MINE TAXI RANK, DROP OFF AND LOAD RETURN USING SAME ROUTE BACK TO BEKKERSDAL
- 7.1.1.3 BEKKERSDAL MAIN TAXI RANK KHOMO-EA-HLABA (Origin), ELISBURG MINE TAXI RANK (Destination) -GPWRDMGWTS0518(1000141001GW00050379)FROM BEKKERSDAL MAIN RANK INTO KHOMO-EA-HLABA STREET, LOAD; PROCEED TO R28 ROAD, TURN LEFT INTO R28, THEN PROCEED STRAIGHT AND CROSS THE FOUR WAY STOP, DROP OFF AND PICK UP, THEN TURN RIGHT INTO A ROAD WHICH PASSES HILLSHAVEN, THEN TURN LEFT INTO A ROAD LEADING TOWARD THE MINE AND TURN LEFT INTO A PRIVATE MINE ROAD 28

LEADING TO ELISBURG MINE RANK AND RETURN THE SAME ROUTE

7.1.1.3 BEKKERSDAL MAIN TAXI RANK KHOMO-EA-HLABA (Origin), POORTJIE MAIN TAXI RANK (Destination) -GPWRDMGWTS0516(1000141001H000050380)FROM BEKKERSDAL MAIN RANK KHOMO-EA-HLABA STREET, LOAD, TURN LEFT INTO R28, PROCEED PAST SIMUNYE SETTLEMENT, PROCEED PASS FOUR WAY STOP, PROCEED ALONG R28 TO ENGEN GARAGE, DROP OFF AND PICK UP, THEN PROCEED STRAIGHT ALONG A ROAD LEADING TO VEREENIGING THEN TURN LEFT INTO A ROAD LEADING TO POORTJIE TAXI RANK, DROP OFF AND LOAD AND RETURN THE SAME ROUTE.

5) 1 x 14 (Seating)

3) 401 SELOPE THAMA STREET, BEKKERSDAL LOCAION, WESTONARIA, 1779 GREATER WESTONARIA TRANSPORT SERVICES

Gazette Number: WR30 (18 Apr 2012)

- 1) AOGPGP0110132 2) T.B SITHOLE 3502040184089 5
- 4) not available New OL
- 6)

7.1.) Proposed List of Routes

- 7.1.1.) Minibus taxi-type service
- 7.1.1.1. BEKKERSDAL MAIN TAXI RANK KHOMO-EA-HLABA (Origin), LIBANON MINE TAXI RANK (Destination) -GPWRDMGWTS0513(1001H51001GZ00050376)FROM BEKEKRSDAL MAIN RANK, LOAD, TURN LEFT INTO KHOMO-EA-HLABA STREET, PROCEED TO R28 ROAD,TURN LEFT INTO R28, TURN RIGHT INTO VANDERBIJL STREET, TURN LEFT AND PROCEED OVER THE RAIL-WAY CROSSING,THEN TURN RIGHT AND LEFT THEN PROCEED STRAIGHT AND TURN RIGHT INTO BRIDGES STREET, PROCEED STRAIGHT TO LIBANON MINE TAXI RANK, DROP OFF AND LOAD

RETURN USING SAME ROUTE BACK TO BEKKERSDAL

- 7.1.1.2. BEKKERSDAL MAIN TAXI RANK KHOMO-EA-HLABA (Origin), VENTERSPOST AND TOWNSHIP PICK UP POINT NEXT TO POST OFFICE (Destination) - GPWRDMGWTS0532(1000141001H100050387)FROM BEKKERSDAL MAIN RANK, LOAD, TURN LEFT INTO KHOMO-EA-HLABA STREET, PROCEED STRAIGHT AND PASS THE R28, TURN RIGHT INTO A ROAD LEADING TO VENTERSPOST, PROCEED AND DROP OFF AT STOP SIGN, TURN RIGHT INTO VENTERSPOST PRIVATE ROAD, PROCEED AND ENTER VENTERSPOST TOWNSHIP TEMPORARY TAXI RANK NEXT TO POST OFFICE, DROP OFF AND LOAD. RETURN BACK THE SAME ROUTE
- 7.1.1.3. BEKKERSDAL MAIN TAXI RANK KHOMO-EA-HLABA (Origin), LERATON HOSPITAL TAXI RANK (Destination) -GPWRDMGWTS0531(1000141001H910050388)FROM BEKKERSDAL MAIN RANK, LOAD, TURN LEFT INTO KHOMO-EA-HLABA STREET, TURN LEFT INTO PANYA-PANYA STREET, PROCEED TO THE NORTH WEST EXIT, TURN RIGHT INTO THE ROAD BETWEEN R28 & R558, THEN STRAIGHT AND TURN LEFT INTO R559. THEN STRAIGHT AND PASS A FOURWAY STOP, AND LEFT INTO LERATONG HOSPITAL MAIN TAXI RANK, DROP OFF AND LOAD. AND RETURN SAME ROUTE
- 7.1.1.4. BEKKERSDAL MAIN TAXI RANK KHOMO-EA-HLABA (Origin), COOKE 1, 2,3 & DOORNKOP MINE TAXI RANK (Destination) - GPWRDMGWTS0530(1000141001HA10050389)FROM BEKKERSDAL MAIN RANK, LOAD, TURN LEFT INTO KHOMO-EA-HLABA STREET, TURN LEFT INTO PANYA-PANYA STREET, THEN PROCEED TOWARDS THE NORTH-WEST, EXIT INTO THE ROAD BETWEEN R28 & R559, THEN TURN RIGHT INTO COOKE 2 MINE RANK, DROP OFF AND LOAD, PROCEED TO COOKE 3 MINE RANK, DROP OFF AND LOAD,PROCEED TO COOKE 1 MINE RANK, DROP OFF AND LOAD,RETURN BACK TO R559, PROCEED AND TURN LEFT INTO R558, PROCEED AND RETURN THE SAME ROUTE TO BEKKERSDAL
- 7.1.1.5. BEKKERSDAL MAIN TAXI RANK KHOMO-EA-HLABA (Origin), LENASIA & BARA MAIN TAXI RANK (STATRADE ROUTE MALL) (Destination) - GPWRDMGWTS0521(1000141001H200050390)FROM BEKKERSDAL MAIN RANK, RIGHT INTO KHOMO-EA-HLABA STREET, LOAD, THEN TURN LEFT INTO R28, THEN TURN LEFT INTO N12 LEADING TO JOHANNESBURG, THEN TURN RIGHT INTO R558 LEADING TO LENASIA, THEN TURN LEFT AND PROCEED OVER THE RAILWAY CROSSING, PROCEED TO MAIN RANK TRADE ROUTE MALL, DROP OFF, THEN BACK TO N12 LEADING TO JOHANNESBURG, THEN TURN LEFT INTO OLD POTCHEFSTROOM ROAD, STRAIGHT, PASS PROTEA GARDENS MALL, DROP OFF, PROCEED TO MOROKA POLICE STATION, DROP OFF ALONG THE ROAD, PROCEED TO PIMVILLE, DROP OFF, PROCEED TO BARAGWANATH TAXI RANK, DROP OFF AND LOAD AND RETURN THE SAME ROUTE.
- 7.1.1.6. BEKKERSDAL MAIN TAXI RANK KHOMO-EA-HLABA (Origin), WESTERN AREAS MINE MAIN TAXI RANK (Destination) - GPWRDMGWTS0517(1000141001GV00050391)FROM BEKKERSDAL MAIN RANK KHOMO-EA-HLABA STREET, LOAD,TURN LEFT INTO R28 PROCEED, PROCEED PAST SIMUNYE SETTLEMENT, PROCEED TO FOUR WAY STOP, DROP OFF AND LOAD THEN TURN LEFT INTO N12, THEN TURN RIGHT INTO A PRIVATE ROAD LEADING STRAIGHT TO WESTERN AREAS MINE TAXI RANK, DROP OFF AND LOAD AND RETURN THE SAME ROUTE
- 7.1.1.7. BEKKERSDAL MAIN TAXI RANK KHOMO-EA-HLABA (Origin), WESTONARIA MAIN TAXI RANK (EDWARD STREET) (Destination) - GPWRDMGWTS0505(1000141001GU00050392)FROM BEKKERSDAL MAIN TAXI RANK, LOAD, TURN RIGHT INTO KHOMO-EA-HLABA STREET, PROCEED AND TURN LEFT INTO R28, PROCEED AND TURN RIGHT INTO VAN DER BEIJL STREET. DROP OFF AND PICK UP, PROCEED TO GRINAKER, DROP OFF AND PICK UP, THEN TURN LEFT TO RAILWAY CROSSING, THEN TURN RIGHT INTO INDUSTRIAL AREA INTO DARFCALL STREET, PROCEED AND TURN LEFT INTO EDWARD AVENUE, PROCEED AND TURN RIGHT INTO THE WESTONARIA EDWARD STREET TAXI RANK. DROP OFF AND LOAD.

RETURN THE SAM EROUTE

ALTERNATIVELY: FROM R28, DROP OFF AT REAKAGA ROAD, PROCEED AND TURN BACK INTO EDWARD STREET, PROCEED ON EDWARD AND DROP OFF ALONG THE ROAD, PROCEED UNTIL YOU EBTER THE WESTONARION EDWARD STREET TAXI RANK

- 7.1.1.8. BEKKERSDAL MAIN TAXI RANK KHOMO-EA-HLABA (Origin), CARLETONVILLE MAIN TAXI RANK (Destination) -GPWRDMGWTS0529(10001410000M10050393)FROM BEKKERSDAL TAXI RANK ON KHOMO-EA-HLABA STREET, LOAD, TURN LEFT INTO R28, PROCEED PAST SIMUNYE SETTLEMENT UNTIL FOURWAY STOP (JOHANNESBURG-POTCHEFSTROOM). TURN RIGHT INTO N12 WEST, PROCEED AND TURN RIGHT INTO R501, PROCEED TO COROBRICK, DROP OFF, PROCEED TO EAST-DRIEFONTEIN ROAD, DROP OFF, PROCEED TO WEST-DRIEFONTEIN ROAD, DROP OFF, PROCEED TO FOURWAY STOP, TURN RIGHT INTO AGNEW ROAD, PROCEED OVER RAILWAY LINE INTO AGATE STREET, PROCEED PASS ANNAN ROAD, THEN TURN INTO ONXY AVENUE, AND THEN TURN LEFT INTO CARLETONVILLE TAXI RANK, DROP OFF AND LOAD AND BACK THE SAME ROUTE
- 7.1.1.9. BEKKERSDAL MAIN TAXI RANK KHOMO-EA-HLABA (Origin), JOHANNESBURG WANDERES MAIN RANK (Destination) - GPWRDMGWTS0524(1000141001H600050394)FROM BEKKERSDAL TAXI RANK, LOAD, PROCEED INTO KHOMO-EA-HLABA STREET, PROCEED PASS BEKKERSDAL WEST CLINIC UNTIL STOP SIGN, TURN RIGHT INTO R28. AT THE FOUR-WAY STOP, TURN LEFT INTO N12, PROCEED PASS ZUURBEKOM GARAGE, DROP OFF AND PICK UP, PROCEED TO LENZ N12 ROBOT, DROP OFF ALONG THE ROAD, PROCEED PASS THE SOWETO TURN-OFF, PROCEED ON N12, TURN LEFT INTO M2 EAST AND THEN TURN INTO RISSIK STREET. TURN RIGHT INTO BREE STREET AND THEN TURN LEFT INTO WANDERERS STREET, PROCEED AND ENTER WANDERES TAXI RANK. DROP OFF AND LOAD AND BACK THE SAME ROUTE.
- 7.1.1.1 BEKKERSDAL MAIN TAXI RANK KHOMO-EA-HLABA (Origin), MACHAENENG TAXI RANK (Destination) -GPWRDMGWTS0547(1000141001H800050395)FROM BEKKERSDAL TAXI RANK, LOAD, TURN LEFT INTO KHOMO-EA-HLABA STREET, PROCEED AND TURN LEFT INTO R28 TO VEREENIGING, PROCEED AND PASS THE JHB-POTCH FOUR-WAY STOP. PROCEED ON R28 AND TURN LEFT INTO GOLDEN HIGHWAY, AND TURN RIGHT INTO EVATON. COLLECT HAWKERS FROM THE FOLLOWING ADDRESS – 293 AVENDAL RD, 276 BATES ROAD, 293 WEST ROAD, 380 AVONDAL ROAD, 277 AVONDAL RD BACK THE SAME ROUTE
- 7.1.1.1 WESTONARIA MAIN TAXI RANK (FORGES STREET) (Origin), RANDFONTEIN STATION MAIN TAXI RANK (Destination) - GPWRDMGWTS0501(1001GT1001G110050397)FROM WESTONARIA FORBES STREET MAIN TAXI RANK, LOAD, PROCEED INTO FORBES STREET, PROCEED INTO BOTHA STREET, PROCEED TO EDWARD STREET, PROCEED INTO R28, DROP-OFF AND LOAD NEXT TO SEGAETSHO ROAD, PROCEED TO NGQONYELA STREET, DROP -OFF AND PICK UP, PROCEED TO FOUR WAYS STOP, DROP OFF, PROCEED TO RANDFONTEIN MAIN REEF ROAD AND THEN TURN LEFT INTO TWEEDE STREET, TURN RIGHT INTO VILLAGE STREET, DROP OFF, PROCEED TO SUTHERLAND STREET, TURN RIGHT INTO RANDFONTEIN STATION MAIN TAXI RANK, DROP OFF AND LOAD. RETURN THE SAME ROUTE
- 7.1.1.1 BEKKERSDAL MAIN TAXI RANK KHOMO-EA-HLABA (Origin), RANDFONTEIN STATION MAIN TAXI RANK (Destination) - GPWRDMGWTS0525(1000141001G110050398)FROM KHOMO-EA-HLABA STREET, LOAD, TURN RIGHT INTO R28 TO RANDFONTEIN, PROCEED TO PELZVALLEY ROAD, DROP OFF AND PICK UP ALONG THE ROAD, PROCEED TO SEGAETSHO ROAD, DROP OFF AND PICK UP, PROCEED TO NGQONYELA STREET, DROP OFF AND PICK UP, PROCEED TO FOUR WAY STOP, DROP OFF, PROCEED TO RANDFONTEIN MAIN REEF ROAD, TURN LEFT INTO TWEEDE STREET, AND TURN RIGHT INTO VILLAGE STREET, DROP OFF, PROCEED TO SUTHERLAND STREET, TURN LEFT AND ENTER RANDFONTEIN STATION MAIN TAXI RANK, DROP OFF AND LOAD AND RETURN SAME ROUTE.
- 7.1.1.1 WESTONARIA MAIN TAXI RANK (DAVIES STREET) (Origin), LEEUDOORN MINE TAXI RANK (Destination) -GPWRDMGWTS0512(1000VO1001GY00050399)FROM WESTONARIA DAVIES STREET MAIN RANK, LOAD, TURN LEFT INTO PRESIDENT STEIN STREET, PROCEED AND TURN RIGHT INTO VAN BIEBEEK STREET, TURN RIGHT INTO JAN BLIGNAUT ROAD, PROCEED AND JOIN N12 LEADING TO POTCEFSTROOM, THEN TURN LEFT INTO A PRIVATE ROAD, DROP OFF AND LOAD, PROCEED PASS GLENHARVIE, THEN TURN RIGHT INTO A PRIVATE ROAD LEADING TO LEEUDORN MINE TAXI RANK, DROP OFF AND LOAD AND RETURN THE SAME ROUTE
- 7.1.1.1 WESTONARIA MAIN TAXI RANK (DAVIES STREET) (Origin), POORTJIE MAIN TAXI RANK (Destination) -GPWRDMGWTS0515(1000VO1001H000050400)FROM WESTONARIA DAVIES STREET RANK, LOAD, PROCEED INTO PRESIDENT STREET, PROCEED INTO NEPTUNUS STREET, THEN TURN RIGHT INTO R28, PROCEED PASS

FOUR WAY STOP, ALONG R28 DROP OFF, PROCEED TO ENGEN GARAGE DROP OFF AND PICK UP, PROCEED TO JACHFONTEIN, DROP OFF AND PICK UP, PROCEED AND TURN LEFT INTO A ROAD LEADING TO POORTJIE MAIN RANK, DROP OFF AND LOAD AND RETURN THE SAME ROUTE

- 7.1.1.1 BEKKERSDAL MAIN TAXI RANK KHOMO-EA-HLABA (Origin), WESTERN AREAS MINE MAIN TAXI RANK (Destination) - GPWRDMGWTS0538(1000VO1001GV00050401)FROM BEKKERSDAL MAIN TAXI RANK, LOAD, TURN LEFT INTO KHOMO-EA-HLABA STREET, TURN LEFT INTO R28, PROCEED PAST SIMUNYE SETTLEMENT, TURN LEFT INTO N12, THEN TURN RIGHT INTO PRIVATE ROAD LEADING TO WESTERN AREAS MINE TAXI RANK, DROP OFF AND LOAD. AND RETURN THE SAME ROUTE
- 7.1.1.1 WESTONARIA MAIN TAXI RANK (DAVIES STREET) (Origin), ELISBURG MINE TAXI RANK (Destination) -GPWRDMGWTS0509(1000VO1001GW00050402)FROM WESTONARIA DAVIES STREET RANK, LOAD, PROCEED INTO PRESIDENT STREET, PROCEED INTO VAN RIEBEECK STREET, PROCEED INTO NEPTUNUS STREET, THEN TURN RIGHT INTO R28, PROCEED PASS FOUR WAY STOP, DROP OFF AND PICK UP ALONG R28, PROCEED INTO R28 ROAD LEADING TO VEREENIGING, THEN TURN RIGHT INTO A PRIVATE ROAD PASSING HILLSHAVEN, DROP OFF AND PICK UP, THEN PROCEED INTO D1520 ROAD, TURN LEFT INTO A PRIVATE ROAD LEADING TO ELISBURG MINE TAXI RANK. DROP OFF AND LOAD AND RETURN THE SAME ROUTE.
- 7.1.1.1 WESTONARIA MAIN TAXI RANK (DAVIES STREET) (Origin), LENASIA & BARA STATION MAIN TAXI RANK (TRADE ROUTE MALL) (Destination) GPWRDMGWTS0522(1000VO1001H300050403)FROM WESTONARIA DAVIES STREET RANK, LOAD, PROCEED INTO PRESIDENT STREET, PROCEED INTO VAN RIEBEECK STREET, PROCEED INTO NEPUTUNUS STREET, TURN RIGHT INTO R28, THEN LEFT INTO N12, PROCEED TO ZUURBEKOM GARAGE, DROP OFF AND LOAD, PROCEED INTO R558, LEADING TO LENASIA, PROCEED OVER THE RAILWAY CROSSING, PROCEED TO TRADE ROUTE MALL MAIN RANK, DROP OFF BACK, RETURN BACK TO N12 LEADING TO JOHANNESBURG, THEN TURN LEFT INTO OLD POTCHEFSTROOM ROAD, PROCEED TO PROTEA GARDEN MALL, DROP OFF, PROCEED TO MOROKA POLICE STATION, DROP OFF ALONG THE ROAD, PROCEED TO PINVILLE, DROP OFF ALONG THE ROAD , PROCEED TO BARAGWANATH TAXI RANK, DROP OFF AND LOAD. AND RETURN THE SAME ROUTE
- 7.1.1.1 WESTONARIA MAIN TAXI RANK (DAVIES STREET) (Origin), KLOOF MINE TAXI RANK (Destination) -GPWRDMGWTS0510(1000VO1001GX00050404)FROM WESTONARIA DAVIES STREET TAXI RANK, LOAD, TURN LEFT INTO PRESIDENT STYN STREET, TURN RIGHT INTO VAN RIEBEECK STREET, TURN RIGHT INTO JAN BLIGNAUT STREET, THEN TURN RIGHT INTO N12 LEADING TO POTCHEFSTROOM, THEN TURN LEFT INTO A PRIVATE ROAD, DROP OFF AND PICK UP, TURN LEFT INTO BURNSKLOOF DRIVE, DROP OFF NEXT TO TOTAL GARAGE, PROCEED AND TURN LEFT INTO WATERKLOOF STREET, PROCEED PASS FOURWAY STOP, TURN RIGHT INTO BLOMSKLOOF DRIVE, PROCEED AND DROP OFF AND PICK UP AT SPAR, PROCEED AND TURN RIGHT INTO DE VILLIERSKLOOF STREET, DROP OFF, PROCEED AND TURN LEFT INTO PROTEA AVENUE, DROP OFF, TURN BACK AT PINE STREET AND RETURN ALONG PROTEA AVENUE, TURN LEFT INTO GLENHARVIE ROAD, PROCEED PASS KLOOF MINE MAIN OFFICES, PROCEED AND TURN LEFT NEXT TO THE KLOOF OLD POST OFFICES, PROCEED AND TURN RIGHT INTO THE MINE MAIN GATE, PROCEED INTO THE MINE TAXI RANK, DROP OFF AND LOAD.RETURN THE SAME ROUTE
- 7.1.1.1 WESTONARIA MAIN TAXI RANK (EDWARD STREET) (Origin), COOKE 3 MINE TAXI RANK (Destination) -GPWRDMGWTS0527(1001GU1001HB10050405)FROM WESTONARIA EDWARD STREET MAIN TAXI RANK, LOAD, TURN RIGHT FORBES STREET, PROCEED AND TURN LEFT INTO VAN REEBIEK STREET, TURN LEFT INTO NEPTUNUS STREET, TURN RIGHT INTO R28, TURN LEFT INTO N12, PROCEED PASS SIMUNYE EXT 4, TURN LEFT INTO COOK SECTION PRIVATE RD, PROCEED ACROSS RAILWAY LINE, PROCEED AND ENTER COOK 3 MINE TAXI RANK, DROP OFF AND LOAD. RETURN THE SAME ROUTE
- 7.1.1.2 WESTONARIA MAIN TAXI RANK (DAVIES STREET) (Origin), VENTERSPOST AND TOWNSHIP PICK UP POINT NEXT TO POST OFFICE (Destination) - GPWRDMGWTS0520(1001GU1001H100050406)FROM WESTONARIA FORBES RANK, LOAD, TURN LEFT INTO FORBES STREET, THEN LEFT INTO CONDRINGTON STREET, THEN RIGHT OVER THE RAILWAY CROSSING, PROCEED AND TURN LEFT INTO VANDERBIJL STREET, PROCEED STRAIGHT TO VENTERPOST MINE, DROP OFF AND LOAD, THEN PROCEED TO VENTERPOST TOWNSHIP, DROP OFF AND LOAD. AND RETURN THE SAME ROUTE.
- 7.1.1.2 WESTONARIA MAIN TAXI RANK (DAVIES STREET) (Origin), RANDFONTEIN STATION MAIN TAXI RANK (Destination) - GPWRDMGWTS0526(1001GT1001G110050407)FROM FORBES STREET TAXI RANK, LOAD, PROCEED INTO FORBES STREET, PROCEED INTO BOTHA STREET, PROCEED UP TO EDWARDS STREET,

TURN RIGHT INTO R28, PROCEED TO PEZVALLEY ROAD, DROP OFF, PROCEED TO SEGAETSHO ROAD DROP OFF, PROCEED TO NGQONYELA STREET, DROP OFF, PROCEED TO FOUR-WAY STOP, DROP OFF, PROCEED TO MAIN REEF ROAD IN RANDFONTEIN, TURN LEFT INTO TWEEDE STREET, TURN RIGHT INTO VILLAGE STREET, DROP OFF, PROCEED TO SUTHERLAND STREET, TURN LEFT INTO RANDFONTEIN STATION TAXI RANK, DROP OFF AND LOAD AND RETURN THE SAME ROUTE.

- 7.1.1.2 BEKKERSDAL MAIN TAXI RANK KHOMO-EA-HLABA (Origin), LEEUDOORN MINE TAXI RANK (Destination) -GPWRDMGWTS0511(1001H51001GY00051613)FROM BEKKERSDAL MAIN TAXI RANK, LOAD, TURN RIGHT INTO KHOMO-EA-HLABA STREET, PROCEED TO R28 ROAD, TURN LEFT INTO R28, THEN TURN RIGHT INTO N12, LEADING TO POTCHEFSTROOM, THEN TURN LEFT INTO A PRIVATE ROAD, DROP OFF AND LOAD, PROCEED PASS GLENHARVIE, THEN TURN RIGHT INTO A PRIVATE ROAD LEADING TO LEEUDORN MINE TAXI RANK DROP OFF AND LOAD AND RETURN THE SAME ROUTE.
- 7.1.1.2 WESTONARIA MAIN TAXI RANK (DAVIES STREET) (Origin), LIBANON MINE TAXI RANK (Destination) -GPWRDMGWTS0514(1000VO1001GZ00051614)FROM WESTONARIA DAVIES STREET TAXI RANK, LOAD, TURN LEFT INTO PRESIDENT STYN STREET, TURN RIGHT INTO BOTHA STREET WHICH JOINS BRIDGES STREET, THEN PROCEED STRAIGHT TO LIBANON MINE TAXI RANK. DROP OFF AND LOAD. AND RETURN THE SAME ROUTE
- 7.1.1.2 WESTONARIA MAIN TAXI RANK (DAVIES STREET) (Origin), CARLETONVILLE MAIN TAXI RANK (Destination) -GPWRDMGWTS0528(1000VO10000M10051617)FROM DAVIES STREET TAXI RANK, LOAD, PROCEED INTO ALLEN STREET, TURN RIGHT INTO BOTHA STREET, TURN LEFT INTO LIBANON GOLD MINE PRIVATE ROAD, THEN TURN RIGHT INTO N12 (JOHANNESBURG-POTCHEFSTROOM ROAD), THEN TURN RIGHT INTO R501, PROCEED PASS COROBRICK, DROP OFF, PROCEED TO EAST-DRIEFONTEIN ROAD, DROP OFF, PROCEED TO WEST-DRIEFONTEIN ROAD, DROP OFF, PROCEED TO FOUR WAY STOP, TURN INTO AGNEW STREET, PROCEED OVER RAILWAY LINE INTO AGATE STREET,PROCEED PASS ANNAN ROAD, THEN TURN INTO ONYX AVENUE, THEN TURN LEFT INTO CARLETONVILLE TAXI RANK, DROP OFF AND LOAD. AND BACK SAME ROUTE.
- 7.1.1.2 BEKKERSDAL MAIN TAXI RANK KHOMO-EA-HLABA (Origin), POORTJIE MAIN TAXI RANK (Destination) -GWRDMGWTS0539(1001H51001H000050377)FROM BEKKERSDAL KHOMO-EA-HLABA TAXI RANK, LOAD, TURN LEFT INTO KHOMO-EA-HLABA STREET, PROCEED AND TURN LEFT INTO R28, PROCEED PASS FOURWAY STOP (JHB-POTCH), PROCEED ON R28 AND ENTER POORTJIE MAIN TAXI RANK, DROP OFF AND LOAD AND BACK USING SAME ROUTE TO BEKKERSDAL VIA WESTONARIA
- 7.1.1.2 BEKKERSDAL MAIN TAXI RANK KHOMO-EA-HLABA (Origin), KLOOF MINE TAXI RANK (Destination) -GPWRDMGWTS0519(1001H51001GX00050378)FROM BEKKERSDAL MAIN RANK INTO KHOMO-EA-HLABA STREET, LOAD, TURN LEFT INTO R28, PROCEED PAST SIMUNYE SETTLEMENT INTO FOURWAY STOP, THEN TURN RIGHT INTO N12, PROCEED TILL PROTEA, DROP OFF AND LOAD ALONG THE ROAD, PROCEED TILL LIBANON PRIVATE ROAD, DROP OFF AND PICK UP ALONG THE ROAD, PROCEED AND TURN LEFT INTO GLENHARVIE PRIVATE ROAD, PROCEED AND TURN LEFT INTO BARNSKLOOF DRIVE, DROP OFF AND PICK UP NEXT TO TOTAL GARAGE, PROCEED AND DROP OFF ALONG THE ROAD TILL STOP SIGN, THEN TURN LEFT INTO WATERSKLOOF STREET, PROCEED PASSING FOUR-WAY STOP, TURN RIGHT INTO BLOMSKLOOF STREET, DROP OFF AND PICK UP AT SPAR, PROCEED AND TURN RIGHT INTO DEVILLIERS KLOOF STREET, DROP OFF AND PICK UP TILL T-JUNCTION, TURN LEFT INTO PROTEA STREET, PROCEED AND DROP OFF/PICK UP TILL PINE STREET AND RETURN THE SAME ROUTE, TURN LEFT INTO GLENHARVIE/KLOOF PRIVATE ROAD, PROCEED PASS KLOOF MINE OFFICES, DROP OFF AND PICK UP ALONG THE ROAD, PROCEED TO THREE WAY STOP AND TURN LEFT INTO KLOOF MINE TAXI RANK, DROP OFF AND LOAD AND BACK THE SAME ROUTE.
- 7.1.1.2 BEKKERSDAL MAIN TAXI RANK KHOMO-EA-HLABA (Origin), ELISBURG MINE TAXI RANK (Destination) -GPWRDMGWTS0518(1000141001GW00050379)FROM BEKKERSDAL MAIN RANK INTO KHOMO-EA-HLABA STREET, LOAD; PROCEED TO R28 ROAD, TURN LEFT INTO R28, THEN PROCEED STRAIGHT AND CROSS THE FOUR WAY STOP, DROP OFF AND PICK UP, THEN TURN RIGHT INTO A ROAD WHICH PASSES HILLSHAVEN, THEN TURN LEFT INTO A ROAD LEADING TOWARD THE MINE AND TURN LEFT INTO A PRIVATE MINE ROAD LEADING TO ELISBURG MINE RANK AND RETURN THE SAME ROUTE
- 7.1.1.2 BEKKERSDAL MAIN TAXI RANK KHOMO-EA-HLABA (Origin), POORTJIE MAIN TAXI RANK (Destination) -GPWRDMGWTS0516(1000141001H000050380)FROM BEKKERSDAL MAIN RANK KHOMO-EA-HLABA STREET, LOAD, TURN LEFT INTO R28, PROCEED PAST SIMUNYE SETTLEMENT, PROCEED PASS FOUR WAY STOP, PROCEED ALONG R28 TO ENGEN GARAGE, DROP OFF AND PICK UP, THEN PROCEED STRAIGHT ALONG A ROAD LEADING TO VEREENIGING THEN TURN LEFT INTO A ROAD LEADING TO POORTJIE TAXI RANK, DROP OFF AND LOAD AND RETURN THE SAME ROUTE.

- 7.1.1.2 WESTONARIA MAIN TAXI RANK (DAVIES STREET) (Origin), WESTERN AREAS MINE MAIN TAXI RANK (Destination) - GPWRDMGWTS0508(1000141001GV00050381)FROM WESTONARIA DAVIES STREET RANK, LOAD, PROCEED INTO PRESIDENT STREET, PROCEED INTO VAN RIEBECK STREET, PROCEED INTO NEPTUNUS STREET, THEN TURN RIGHT INTO R28, PROCEED AND TURN LEFT INTO N12, THEN TURN RIGHT INTO A PRIVATE ROAD LEADING STRAIGHT TO WESTERN AREAS MINE TAXI RANK, DROP OFF AND LOAD AND RETURN THE SAME ROUTE.
- 7.1.1.3 BEKKERSDAL MAIN TAXI RANK KHOMO-EA-HLABA (Origin), LEEUDOORN MINE TAXI RANK (Destination) -GPWRDMGWTS0533(1000141001GY00050382)FROM BEKKERSDAL MAIN RANK, LOAD, TURN LEFT INTO KHOMO-EA-HLABA STREET, PROCEED AND TURN LEFT INTO R28, THEN TURN RIGHT INTO N12, TURN LEFT INTO PRIVATE ROAD PASSING GLENHARVIE, THEN TURN RIGHT INTO LEEUDORN MINE TAXI RANK, DROP OFF AND LOAD. AND RETURN SAME ROUTE
- 7.1.1.3 BEKKERSDAL MAIN TAXI RANK KHOMO-EA-HLABA (Origin), LIBANON MINE TAXI RANK (Destination) -GPWRDMGWTS0534(1000141001GZ00050383)FROM BEKEKRSDAL MAIN RANK, LOAD, TURN LEFT INTO KHOMO-EA-HLABA STREET, PROCEED AND TURN LEFT INTO R28, TURN RIGHT INTO VANDERBIJL STREET, TURN LEFT AND PROCEED OVER RAILWAY LINE, TURN RIGHT INTO BRIDGES STREET, THEN PROCEED STRAIGHT TO LIBANON MINE TAXI RANK, DROP OFF AND LOAD RETURN USING SAME ROUTE BACK TO BEKKERSDAL
- 7.1.1.3 BEKKERSDAL MAIN TAXI RANK KHOMO-EA-HLABA (Origin), KLOOF MINE TAXI RANK (Destination) -GWRDMGWTS0536(1000141001GX00050384)FROM BEKKERSDAL MAIN RANK, LOAD, TURN LEFT INTO KHOMO-EA-HLABA STREET, PROCEED AND TURN LEFT INTO R28, TURN RIGHT INTO N12, THEN TURN LEFT INTO ROAD PASSING GLENHARVIE, THEN TURN LEFT INTO PRIVATE ROAD LEADING STRAIGHT TO KLOOF MINE TAXI RANK, DROP OFF AND LOAD AND RETURN BACK SAME ROUTE
- 7.1.1.3 BEKKERSDAL MAIN TAXI RANK KHOMO-EA-HLABA (Origin), CARLETONVILLE MAIN TAXI RANK (Destination) -GPWRDMGWTS0535(10001410000M10050385)FROM BEKKERSDAL MAIN RANK, LOAD, TURN LEFT INTO KHOMO-EA-HLABA STREET, PROCEED AND TURN LEFT INTO R28, PROCEED TILL FOUR-WAY STOP (JHB-POTCH), TURN RIGHT INTO N12 WEST, PROCEED AND TURN RIGHT INTO R501, PROCEED UNTIL FOUR-WAY STOP, TURN RIGHT INTO ADNEW STREET, PROCEED OVER RAILWAY LINE INTO AGATE STREET, PROCEED ACROSS ANNAN ROAD, PROCEED INTO ONXY AVENUE, THEN TURN LEFT INTO CARLETONVILLE TAXI RANK, DROP OFF AND LOAD AND BACK THE SAME ROUTE
- 7.1.1.3 BEKKERSDAL MAIN TAXI RANK KHOMO-EA-HLABA (Origin), ELISBURG MINE TAXI RANK (Destination) -GPWRDMGWTS0537(1000141001GW00050386)FROM BEKKERSDAL MAIN RANK, LOAD, TURN LEFT INTO KHOMO-EA-HLABA STREET, PROCEED AND TURN LEFT INTO R28,TURN RIGHT INTO N12, PROCEED STRAIGHT UNTIL TURNING RIGHT INTO ROAD PASSING HILLSHAVEN, TURN LEFT INTO ROAD LEADING TO ELISBURG MINE TAXI RANK, DROP OFF AND LOAD AND RETURN BACK TO BEKKERSDAL PASS WESTONARIA

1) AOGPGP0110199 2) RM NKUMANE 530813515918 8	3) 5 DLAMINI STRRET, BEKKERSDAL, WESTONARIA, 1780 GREATER WESTONARIA TRANSPORT SERVICES
4) not available New OL6)	5) 1 x 14 (Seating) Gazette Number: WR30 (18 Apr 2012)

- 7.1.) Proposed List of Routes
- 7.1.1.) Minibus taxi-type service
- 7.1.1.1. BEKKERSDAL MAIN TAXI RANK KHOMO-EA-HLABA (Origin), CARLETONVILLE MAIN TAXI RANK (Destination) -GPWRDMGWTS0535(10001410000M10050385)FROM BEKKERSDAL MAIN RANK, LOAD, TURN LEFT INTO KHOMO-EA-HLABA STREET, PROCEED AND TURN LEFT INTO R28, PROCEED TILL FOUR-WAY STOP (JHB-POTCH), TURN RIGHT INTO N12 WEST, PROCEED AND TURN RIGHT INTO R501, PROCEED UNTIL FOUR-WAY STOP, TURN RIGHT INTO ADNEW STREET, PROCEED OVER RAILWAY LINE INTO AGATE STREET, PROCEED ACROSS ANNAN ROAD, PROCEED INTO ONXY AVENUE, THEN TURN LEFT INTO CARLETONVILLE TAXI RANK, DROP OFF AND LOAD AND BACK THE SAME ROUTE
- 7.1.1.2. BEKKERSDAL MAIN TAXI RANK KHOMO-EA-HLABA (Origin), ELISBURG MINE TAXI RANK (Destination) -GPWRDMGWTS0537(1000141001GW00050386)FROM BEKKERSDAL MAIN RANK, LOAD, TURN LEFT INTO

KHOMO-EA-HLABA STREET, PROCEED AND TURN LEFT INTO R28,TURN RIGHT INTO N12, PROCEED STRAIGHT UNTIL TURNING RIGHT INTO ROAD PASSING HILLSHAVEN, TURN LEFT INTO ROAD LEADING TO ELISBURG MINE TAXI RANK, DROP OFF AND LOAD AND RETURN BACK TO BEKKERSDAL PASS WESTONARIA

- 7.1.1.3. BEKKERSDAL MAIN TAXI RANK KHOMO-EA-HLABA (Origin), LIBANON MINE TAXI RANK (Destination) -GPWRDMGWTS0534(1000141001GZ00050383)FROM BEKEKRSDAL MAIN RANK, LOAD, TURN LEFT INTO KHOMO-EA-HLABA STREET, PROCEED AND TURN LEFT INTO R28, TURN RIGHT INTO VANDERBIJL STREET, TURN LEFT AND PROCEED OVER RAILWAY LINE, TURN RIGHT INTO BRIDGES STREET, THEN PROCEED STRAIGHT TO LIBANON MINE TAXI RANK, DROP OFF AND LOAD RETURN USING SAME ROUTE BACK TO BEKKERSDAL
- 7.1.1.4. BEKKERSDAL MAIN TAXI RANK KHOMO-EA-HLABA (Origin), KLOOF MINE TAXI RANK (Destination) -GWRDMGWTS0536(1000141001GX00050384)FROM BEKKERSDAL MAIN RANK, LOAD, TURN LEFT INTO KHOMO-EA-HLABA STREET, PROCEED AND TURN LEFT INTO R28, TURN RIGHT INTO N12, THEN TURN LEFT INTO ROAD PASSING GLENHARVIE, THEN TURN LEFT INTO PRIVATE ROAD LEADING STRAIGHT TO KLOOF MINE TAXI RANK, DROP OFF AND LOAD AND RETURN BACK SAME ROUTE
- 7.1.1.5. WESTONARIA MAIN TAXI RANK (DAVIES STREET) (Origin), WESTERN AREAS MINE MAIN TAXI RANK (Destination) - GPWRDMGWTS0508(1000141001GV00050381)FROM WESTONARIA DAVIES STREET RANK, LOAD, PROCEED INTO PRESIDENT STREET, PROCEED INTO VAN RIEBECK STREET, PROCEED INTO NEPTUNUS STREET, THEN TURN RIGHT INTO R28, PROCEED AND TURN LEFT INTO N12, THEN TURN RIGHT INTO A PRIVATE ROAD LEADING STRAIGHT TO WESTERN AREAS MINE TAXI RANK, DROP OFF AND LOAD AND RETURN THE SAME ROUTE.
- 7.1.1.6. BEKKERSDAL MAIN TAXI RANK KHOMO-EA-HLABA (Origin), LEEUDOORN MINE TAXI RANK (Destination) -GPWRDMGWTS0533(1000141001GY00050382)FROM BEKKERSDAL MAIN RANK, LOAD, TURN LEFT INTO KHOMO-EA-HLABA STREET, PROCEED AND TURN LEFT INTO R28, THEN TURN RIGHT INTO N12, TURN LEFT INTO PRIVATE ROAD PASSING GLENHARVIE, THEN TURN RIGHT INTO LEEUDORN MINE TAXI RANK, DROP OFF AND LOAD. AND RETURN SAME ROUTE
- 7.1.1.7. BEKKERSDAL MAIN TAXI RANK KHOMO-EA-HLABA (Origin), ELISBURG MINE TAXI RANK (Destination) -GPWRDMGWTS0518(1000141001GW00050379)FROM BEKKERSDAL MAIN RANK INTO KHOMO-EA-HLABA STREET, LOAD; PROCEED TO R28 ROAD, TURN LEFT INTO R28, THEN PROCEED STRAIGHT AND CROSS THE FOUR WAY STOP, DROP OFF AND PICK UP, THEN TURN RIGHT INTO A ROAD WHICH PASSES HILLSHAVEN, THEN TURN LEFT INTO A ROAD LEADING TOWARD THE MINE AND TURN LEFT INTO A PRIVATE MINE ROAD LEADING TO ELISBURG MINE RANK AND RETURN THE SAME ROUTE
- 7.1.1.8. BEKKERSDAL MAIN TAXI RANK KHOMO-EA-HLABA (Origin), POORTJIE MAIN TAXI RANK (Destination) -GPWRDMGWTS0516(1000141001H000050380)FROM BEKKERSDAL MAIN RANK KHOMO-EA-HLABA STREET, LOAD, TURN LEFT INTO R28, PROCEED PAST SIMUNYE SETTLEMENT, PROCEED PASS FOUR WAY STOP, PROCEED ALONG R28 TO ENGEN GARAGE, DROP OFF AND PICK UP, THEN PROCEED STRAIGHT ALONG A ROAD LEADING TO VEREENIGING THEN TURN LEFT INTO A ROAD LEADING TO POORTJIE TAXI RANK, DROP OFF AND LOAD AND RETURN THE SAME ROUTE.
- 7.1.1.9. BEKKERSDAL MAIN TAXI RANK KHOMO-EA-HLABA (Origin), POORTJIE MAIN TAXI RANK (Destination) -GWRDMGWTS0539(1001H51001H000050377)FROM BEKKERSDAL KHOMO-EA-HLABA TAXI RANK, LOAD, TURN LEFT INTO KHOMO-EA-HLABA STREET, PROCEED AND TURN LEFT INTO R28, PROCEED PASS FOURWAY STOP (JHB-POTCH), PROCEED ON R28 AND ENTER POORTJIE MAIN TAXI RANK, DROP OFF AND LOAD AND BACK USING SAME ROUTE TO BEKKERSDAL VIA WESTONARIA
- 7.1.1.1 BEKKERSDAL MAIN TAXI RANK KHOMO-EA-HLABA (Origin), KLOOF MINE TAXI RANK (Destination) -GPWRDMGWTS0519(1001H51001GX00050378)FROM BEKKERSDAL MAIN RANK INTO KHOMO-EA-HLABA STREET, LOAD, TURN LEFT INTO R28, PROCEED PAST SIMUNYE SETTLEMENT INTO FOURWAY STOP, THEN TURN RIGHT INTO N12, PROCEED TILL PROTEA, DROP OFF AND LOAD ALONG THE ROAD, PROCEED TILL LIBANON PRIVATE ROAD, DROP OFF AND PICK UP ALONG THE ROAD, PROCEED AND TURN LEFT INTO GLENHARVIE PRIVATE ROAD, PROCEED AND TURN LEFT INTO BARNSKLOOF DRIVE, DROP OFF AND PICK UP NEXT TO TOTAL GARAGE, PROCEED AND DROP OFF ALONG THE ROAD TILL STOP SIGN, THEN TURN LEFT INTO WATERSKLOOF STREET, PROCEED PASSING FOUR-WAY STOP, TURN RIGHT INTO BLOMSKLOOF STREET, DROP OFF AND PICK UP AT SPAR, PROCEED AND TURN RIGHT INTO DEVILLIERS KLOOF STREET, DROP OFF AND PICK UP TILL T-JUNCTION, TURN LEFT INTO PROTEA STREET, PROCEED AND DROP OFF/PICK UP TILL PINE STREET AND RETURN THE SAME ROUTE, TURN LEFT INTO GLENHARVIE/KLOOF PRIVATE ROAD,

PROCEED PASS KLOOF MINE OFFICES, DROP OFF AND PICK UP ALONG THE ROAD, PROCEED TO THREE WAY STOP AND TURN LEFT INTO KLOOF MINE TAXI RANK, DROP OFF AND LOAD AND BACK THE SAME ROUTE.

- 7.1.1.1 WESTONARIA MAIN TAXI RANK (DAVIES STREET) (Origin), CARLETONVILLE MAIN TAXI RANK (Destination) -GPWRDMGWTS0528(1000VO10000M10051617)FROM DAVIES STREET TAXI RANK, LOAD, PROCEED INTO ALLEN STREET, TURN RIGHT INTO BOTHA STREET, TURN LEFT INTO LIBANON GOLD MINE PRIVATE ROAD, THEN TURN RIGHT INTO N12 (JOHANNESBURG-POTCHEFSTROOM ROAD), THEN TURN RIGHT INTO R501, PROCEED PASS COROBRICK, DROP OFF, PROCEED TO EAST-DRIEFONTEIN ROAD, DROP OFF, PROCEED TO WEST-DRIEFONTEIN ROAD, DROP OFF, PROCEED TO FOUR WAY STOP, TURN INTO AGNEW STREET, PROCEED OVER RAILWAY LINE INTO AGATE STREET,PROCEED PASS ANNAN ROAD, THEN TURN INTO ONYX AVENUE, THEN TURN LEFT INTO CARLETONVILLE TAXI RANK, DROP OFF AND LOAD. AND BACK SAME ROUTE.
- 7.1.1.1 BEKKERSDAL MAIN TAXI RANK KHOMO-EA-HLABA (Origin), LEEUDOORN MINE TAXI RANK (Destination) -GPWRDMGWTS0511(1001H51001GY00051613)FROM BEKKERSDAL MAIN TAXI RANK, LOAD, TURN RIGHT INTO KHOMO-EA-HLABA STREET, PROCEED TO R28 ROAD, TURN LEFT INTO R28, THEN TURN RIGHT INTO N12, LEADING TO POTCHEFSTROOM, THEN TURN LEFT INTO A PRIVATE ROAD, DROP OFF AND LOAD, PROCEED PASS GLENHARVIE, THEN TURN RIGHT INTO A PRIVATE ROAD LEADING TO LEEUDORN MINE TAXI RANK DROP OFF AND LOAD AND RETURN THE SAME ROUTE.
- 7.1.1.1 WESTONARIA MAIN TAXI RANK (DAVIES STREET) (Origin), LIBANON MINE TAXI RANK (Destination) -GPWRDMGWTS0514(1000VO1001GZ00051614)FROM WESTONARIA DAVIES STREET TAXI RANK, LOAD, TURN LEFT INTO PRESIDENT STYN STREET, TURN RIGHT INTO BOTHA STREET WHICH JOINS BRIDGES STREET, THEN PROCEED STRAIGHT TO LIBANON MINE TAXI RANK. DROP OFF AND LOAD. AND RETURN THE SAME ROUTE
- 7.1.1.1 WESTONARIA MAIN TAXI RANK (DAVIES STREET) (Origin), VENTERSPOST AND TOWNSHIP PICK UP POINT NEXT TO POST OFFICE (Destination) - GPWRDMGWTS0520(1001GU1001H100050406)FROM WESTONARIA FORBES RANK, LOAD, TURN LEFT INTO FORBES STREET, THEN LEFT INTO CONDRINGTON STREET, THEN RIGHT OVER THE RAILWAY CROSSING, PROCEED AND TURN LEFT INTO VANDERBIJL STREET, PROCEED STRAIGHT TO VENTERPOST MINE, DROP OFF AND LOAD, THEN PROCEED TO VENTERPOST TOWNSHIP, DROP OFF AND LOAD. AND RETURN THE SAME ROUTE.
- 7.1.1.1 WESTONARIA MAIN TAXI RANK (DAVIES STREET) (Origin), RANDFONTEIN STATION MAIN TAXI RANK (Destination) - GPWRDMGWTS0526(1001GT1001G110050407)FROM FORBES STREET TAXI RANK, LOAD, PROCEED INTO FORBES STREET, PROCEED INTO BOTHA STREET, PROCEED UP TO EDWARDS STREET, TURN RIGHT INTO R28, PROCEED TO PEZVALLEY ROAD, DROP OFF, PROCEED TO SEGAETSHO ROAD DROP OFF, PROCEED TO NGQONYELA STREET, DROP OFF, PROCEED TO FOUR-WAY STOP, DROP OFF, PROCEED TO MAIN REEF ROAD IN RANDFONTEIN, TURN LEFT INTO TWEEDE STREET, TURN RIGHT INTO VILLAGE STREET, DROP OFF, PROCEED TO SUTHERLAND STREET, TURN LEFT INTO RANDFONTEIN STATION TAXI RANK, DROP OFF AND LOAD AND RETURN THE SAME ROUTE.
- 7.1.1.1 WESTONARIA MAIN TAXI RANK (DAVIES STREET) (Origin), KLOOF MINE TAXI RANK (Destination) -GPWRDMGWTS0510(1000VO1001GX00050404)FROM WESTONARIA DAVIES STREET TAXI RANK, LOAD, TURN LEFT INTO PRESIDENT STYN STREET, TURN RIGHT INTO VAN RIEBEECK STREET, TURN RIGHT INTO JAN BLIGNAUT STREET, THEN TURN RIGHT INTO N12 LEADING TO POTCHEFSTROOM, THEN TURN LEFT INTO A PRIVATE ROAD, DROP OFF AND PICK UP, TURN LEFT INTO BURNSKLOOF DRIVE, DROP OFF NEXT TO TOTAL GARAGE, PROCEED AND TURN LEFT INTO WATERKLOOF STREET, PROCEED PASS FOURWAY STOP, TURN RIGHT INTO BLOMSKLOOF DRIVE, PROCEED AND DROP OFF AND PICK UP AT SPAR, PROCEED AND TURN RIGHT INTO BULIERSKLOOF STREET, DROP OFF, PROCEED AND TURN LEFT INTO PROTEA AVENUE, DROP OFF, TURN BACK AT PINE STREET AND RETURN ALONG PROTEA AVENUE, TURN LEFT INTO GLENHARVIE ROAD, PROCEED PASS KLOOF MINE MAIN OFFICES, PROCEED AND TURN LEFT INTO THE KLOOF OLD POST OFFICES, PROCEED AND TURN RIGHT INTO THE MINE MAIN GATE, PROCEED INTO THE MINE TAXI RANK, DROP OFF AND LOAD.RETURN THE SAME ROUTE
- 7.1.1.1 WESTONARIA MAIN TAXI RANK (EDWARD STREET) (Origin), COOKE 3 MINE TAXI RANK (Destination) -GPWRDMGWTS0527(1001GU1001HB10050405)FROM WESTONARIA EDWARD STREET MAIN TAXI RANK, LOAD, TURN RIGHT FORBES STREET, PROCEED AND TURN LEFT INTO VAN REEBIEK STREET, TURN LEFT INTO NEPTUNUS STREET, TURN RIGHT INTO R28, TURN LEFT INTO N12, PROCEED PASS SIMUNYE EXT 4, TURN LEFT INTO COOK SECTION PRIVATE RD, PROCEED ACROSS RAILWAY LINE, PROCEED AND ENTER COOK 3 MINE TAXI RANK, DROP OFF AND LOAD. RETURN THE SAME ROUTE

- 7.1.1.1 WESTONARIA MAIN TAXI RANK (DAVIES STREET) (Origin), ELISBURG MINE TAXI RANK (Destination) -GPWRDMGWTS0509(1000VO1001GW00050402)FROM WESTONARIA DAVIES STREET RANK, LOAD, PROCEED INTO PRESIDENT STREET, PROCEED INTO VAN RIEBEECK STREET, PROCEED INTO NEPTUNUS STREET, THEN TURN RIGHT INTO R28, PROCEED PASS FOUR WAY STOP, DROP OFF AND PICK UP ALONG R28, PROCEED INTO R28 ROAD LEADING TO VEREENIGING, THEN TURN RIGHT INTO A PRIVATE ROAD PASSING HILLSHAVEN, DROP OFF AND PICK UP, THEN PROCEED INTO D1520 ROAD, TURN LEFT INTO A PRIVATE ROAD LEADING TO ELISBURG MINE TAXI RANK. DROP OFF AND LOAD AND RETURN THE SAME ROUTE.
- 7.1.1.1 WESTONARIA MAIN TAXI RANK (DAVIES STREET) (Origin), LENASIA & BARA STATION MAIN TAXI RANK (TRADE ROUTE MALL) (Destination) - GPWRDMGWTS0522(1000VO1001H300050403)FROM WESTONARIA DAVIES STREET RANK, LOAD, PROCEED INTO PRESIDENT STREET, PROCEED INTO VAN RIEBEECK STREET, PROCEED INTO NEPUTUNUS STREET, TURN RIGHT INTO R28, THEN LEFT INTO N12, PROCEED TO ZUURBEKOM GARAGE, DROP OFF AND LOAD, PROCEED INTO R558, LEADING TO LENASIA, PROCEED OVER THE RAILWAY CROSSING, PROCEED TO TRADE ROUTE MALL MAIN RANK, DROP OFF BACK, RETURN BACK TO N12 LEADING TO JOHANNESBURG, THEN TURN LEFT INTO OLD POTCHEFSTROOM ROAD, PROCEED TO PROTEA GARDEN MALL, DROP OFF, PROCEED TO MOROKA POLICE STATION, DROP OFF ALONG THE ROAD, PROCEED TO PIMVILLE, DROP OFF ALONG THE ROAD, PROCEED TO BARAGWANATH TAXI RANK, DROP OFF AND LOAD.

AND RETURN THE SAME ROUTE

- 7.1.1.2 WESTONARIA MAIN TAXI RANK (DAVIES STREET) (Origin), POORTJIE MAIN TAXI RANK (Destination) -GPWRDMGWTS0515(1000VO1001H000050400)FROM WESTONARIA DAVIES STREET RANK, LOAD, PROCEED INTO PRESIDENT STREET, PROCEED INTO NEPTUNUS STREET, THEN TURN RIGHT INTO R28, PROCEED PASS FOUR WAY STOP, ALONG R28 DROP OFF, PROCEED TO ENGEN GARAGE DROP OFF AND PICK UP, PROCEED TO JACHFONTEIN, DROP OFF AND PICK UP, PROCEED AND TURN LEFT INTO A ROAD LEADING TO POORTJIE MAIN RANK, DROP OFF AND LOAD AND RETURN THE SAME ROUTE
- 7.1.1.2 BEKKERSDAL MAIN TAXI RANK KHOMO-EA-HLABA (Origin), WESTERN AREAS MINE MAIN TAXI RANK (Destination) - GPWRDMGWTS0538(1000VO1001GV00050401)FROM BEKKERSDAL MAIN TAXI RANK, LOAD, TURN LEFT INTO KHOMO-EA-HLABA STREET, TURN LEFT INTO R28, PROCEED PAST SIMUNYE SETTLEMENT, TURN LEFT INTO N12, THEN TURN RIGHT INTO PRIVATE ROAD LEADING TO WESTERN AREAS MINE TAXI RANK, DROP OFF AND LOAD. AND RETURN THE SAME ROUTE
- 7.1.1.2 BEKKERSDAL MAIN TAXI RANK KHOMO-EA-HLABA (Origin), RANDFONTEIN STATION MAIN TAXI RANK (Destination) - GPWRDMGWTS0525(1000141001G110050398)FROM KHOMO-EA-HLABA STREET, LOAD, TURN RIGHT INTO R28 TO RANDFONTEIN, PROCEED TO PELZVALLEY ROAD, DROP OFF AND PICK UP ALONG THE ROAD, PROCEED TO SEGAETSHO ROAD, DROP OFF AND PICK UP, PROCEED TO NGQONYELA STREET, DROP OFF AND PICK UP, PROCEED TO FOUR WAY STOP, DROP OFF, PROCEED TO RANDFONTEIN MAIN REEF ROAD, TURN LEFT INTO TWEEDE STREET, AND TURN RIGHT INTO VILLAGE STREET, DROP OFF, PROCEED TO SUTHERLAND STREET, TURN LEFT AND ENTER RANDFONTEIN STATION MAIN TAXI RANK, DROP OFF AND LOAD AND RETURN SAME ROUTE.
- 7.1.1.2 WESTONARIA MAIN TAXI RANK (DAVIES STREET) (Origin), LEEUDOORN MINE TAXI RANK (Destination) -GPWRDMGWTS0512(1000VO1001GY00050399)FROM WESTONARIA DAVIES STREET MAIN RANK, LOAD, TURN LEFT INTO PRESIDENT STEIN STREET, PROCEED AND TURN RIGHT INTO VAN BIEBEEK STREET, TURN RIGHT INTO JAN BLIGNAUT ROAD, PROCEED AND JOIN N12 LEADING TO POTCEFSTROOM, THEN TURN LEFT INTO A PRIVATE ROAD, DROP OFF AND LOAD, PROCEED PASS GLENHARVIE, THEN TURN RIGHT INTO A PRIVATE ROAD LEADING TO LEEUDORN MINE TAXI RANK, DROP OFF AND LOAD AND RETURN THE SAME ROUTE
- 7.1.1.2 BEKKERSDAL MAIN TAXI RANK KHOMO-EA-HLABA (Origin), MACHAENENG TAXI RANK (Destination) -GPWRDMGWTS0547(1000141001H800050395)FROM BEKKERSDAL TAXI RANK, LOAD, TURN LEFT INTO KHOMO-EA-HLABA STREET, PROCEED AND TURN LEFT INTO R28 TO VEREENIGING, PROCEED AND PASS THE JHB-POTCH FOUR-WAY STOP. PROCEED ON R28 AND TURN LEFT INTO GOLDEN HIGHWAY, AND TURN RIGHT INTO EVATON. COLLECT HAWKERS FROM THE FOLLOWING ADDRESS – 293 AVENDAL RD, 276 BATES ROAD, 293 WEST ROAD, 380 AVONDAL ROAD, 277 AVONDAL RD BACK THE SAME ROUTE
- 7.1.1.2 WESTONARIA MAIN TAXI RANK (FORGES STREET) (Origin), RANDFONTEIN STATION MAIN TAXI RANK (Destination) - GPWRDMGWTS0501(1001GT1001G110050397)FROM WESTONARIA FORBES STREET MAIN TAXI RANK, LOAD, PROCEED INTO FORBES STREET, PROCEED INTO BOTHA STREET, PROCEED TO EDWARD STREET, PROCEED INTO R28, DROP-OFF AND LOAD NEXT TO SEGAETSHO ROAD, PROCEED TO NGQONYELA STREET, DROP -OFF AND PICK UP, PROCEED TO FOUR WAYS STOP, DROP OFF, PROCEED TO RANDFONTEIN MAIN REEF ROAD AND THEN TURN LEFT INTO TWEEDE STREET, TURN RIGHT INTO VILLAGE STREET, DROP

OFF, PROCEED TO SUTHERLAND STREET, TURN RIGHT INTO RANDFONTEIN STATION MAIN TAXI RANK, DROP OFF AND LOAD. RETURN THE SAME ROUTE

- 7.1.1.2 BEKKERSDAL MAIN TAXI RANK KHOMO-EA-HLABA (Origin), CARLETONVILLE MAIN TAXI RANK (Destination) -GPWRDMGWTS0529(10001410000M10050393)FROM BEKKERSDAL TAXI RANK ON KHOMO-EA-HLABA STREET, LOAD, TURN LEFT INTO R28, PROCEED PAST SIMUNYE SETTLEMENT UNTIL FOURWAY STOP (JOHANNESBURG-POTCHEFSTROOM). TURN RIGHT INTO N12 WEST, PROCEED AND TURN RIGHT INTO R501, PROCEED TO COROBRICK, DROP OFF, PROCEED TO EAST-DRIEFONTEIN ROAD, DROP OFF, PROCEED TO WEST-DRIEFONTEIN ROAD, DROP OFF, PROCEED TO FOURWAY STOP, TURN RIGHT INTO AGNEW ROAD, PROCEED OVER RAILWAY LINE INTO AGATE STREET, PROCEED PASS ANNAN ROAD, THEN TURN INTO ONXY AVENUE, AND THEN TURN LEFT INTO CARLETONVILLE TAXI RANK, DROP OFF AND LOAD AND BACK THE SAME ROUTE
- 7.1.1.2 BEKKERSDAL MAIN TAXI RANK KHOMO-EA-HLABA (Origin), JOHANNESBURG WANDERES MAIN RANK (Destination) - GPWRDMGWTS0524(1000141001H600050394)FROM BEKKERSDAL TAXI RANK, LOAD, PROCEED INTO KHOMO-EA-HLABA STREET, PROCEED PASS BEKKERSDAL WEST CLINIC UNTIL STOP SIGN, TURN RIGHT INTO R28. AT THE FOUR-WAY STOP, TURN LEFT INTO N12, PROCEED PASS ZUURBEKOM GARAGE, DROP OFF AND PICK UP, PROCEED TO LENZ N12 ROBOT, DROP OFF ALONG THE ROAD, PROCEED PASS THE SOWETO TURN-OFF, PROCEED ON N12, TURN LEFT INTO M2 EAST AND THEN TURN INTO RISSIK STREET. TURN RIGHT INTO BREE STREET AND THEN TURN LEFT INTO WANDERERS STREET, PROCEED AND ENTER WANDERES TAXI RANK. DROP OFF AND LOAD AND BACK THE SAME ROUTE.
- 7.1.1.2 BEKKERSDAL MAIN TAXI RANK KHOMO-EA-HLABA (Origin), WESTERN AREAS MINE MAIN TAXI RANK (Destination) - GPWRDMGWTS0517(1000141001GV00050391)FROM BEKKERSDAL MAIN RANK KHOMO-EA-HLABA STREET, LOAD,TURN LEFT INTO R28 PROCEED, PROCEED PAST SIMUNYE SETTLEMENT, PROCEED TO FOUR WAY STOP, DROP OFF AND LOAD THEN TURN LEFT INTO N12, THEN TURN RIGHT INTO A PRIVATE ROAD LEADING STRAIGHT TO WESTERN AREAS MINE TAXI RANK, DROP OFF AND LOAD AND RETURN THE SAME ROUTE
- 7.1.1.2 BEKKERSDAL MAIN TAXI RANK KHOMO-EA-HLABA (Origin), WESTONARIA MAIN TAXI RANK (EDWARD STREET) (Destination) - GPWRDMGWTS0505(1000141001GU00050392)FROM BEKKERSDAL MAIN TAXI RANK, LOAD, TURN RIGHT INTO KHOMO-EA-HLABA STREET, PROCEED AND TURN LEFT INTO R28, PROCEED AND TURN RIGHT INTO VAN DER BEIJL STREET. DROP OFF AND PICK UP, PROCEED TO GRINAKER, DROP OFF AND PICK UP, THEN TURN LEFT TO RAILWAY CROSSING, THEN TURN RIGHT INTO INDUSTRIAL AREA INTO DARFCALL STREET, PROCEED AND TURN LEFT INTO EDWARD AVENUE, PROCEED AND TURN RIGHT INTO THE WESTONARIA EDWARD STREET TAXI RANK. DROP OFF AND LOAD.

RETURN THE SAM EROUTE

ALTERNATIVELY: FROM R28, DROP OFF AT REAKAGA ROAD, PROCEED AND TURN BACK INTO EDWARD STREET, PROCEED ON EDWARD AND DROP OFF ALONG THE ROAD, PROCEED UNTIL YOU EBTER THE WESTONARION EDWARD STREET TAXI RANK

- 7.1.1.3 BEKKERSDAL MAIN TAXI RANK KHOMO-EA-HLABA (Origin), COOKE 1, 2,3 & DOORNKOP MINE TAXI RANK (Destination) - GPWRDMGWTS0530(1000141001HA10050389)FROM BEKKERSDAL MAIN RANK, LOAD, TURN LEFT INTO KHOMO-EA-HLABA STREET, TURN LEFT INTO PANYA-PANYA STREET, THEN PROCEED TOWARDS THE NORTH-WEST, EXIT INTO THE ROAD BETWEEN R28 & R559, THEN TURN RIGHT INTO COOKE 2 MINE RANK, DROP OFF AND LOAD, PROCEED TO COOKE 3 MINE RANK, DROP OFF AND LOAD,PROCEED TO COOKE 1 MINE RANK, DROP OFF AND LOAD, RETURN BACK TO R559, PROCEED AND TURN LEFT INTO R558, PROCEED AND RETURN THE SAME ROUTE TO BEKKERSDAL
- 7.1.1.3 BEKKERSDAL MAIN TAXI RANK KHOMO-EA-HLABA (Origin), LENASIA & BARA MAIN TAXI RANK (STATRADE ROUTE MALL) (Destination) - GPWRDMGWTS0521(1000141001H200050390)FROM BEKKERSDAL MAIN RANK, RIGHT INTO KHOMO-EA-HLABA STREET, LOAD, THEN TURN LEFT INTO R28, THEN TURN LEFT INTO N12 LEADING TO JOHANNESBURG, THEN TURN RIGHT INTO R558 LEADING TO LENASIA, THEN TURN LEFT AND PROCEED OVER THE RAILWAY CROSSING, PROCEED TO MAIN RANK TRADE ROUTE MALL, DROP OFF, THEN BACK TO N12 LEADING TO JOHANNESBURG, THEN TURN LEFT INTO OLD POTCHEFSTROOM ROAD, STRAIGHT, PASS PROTEA GARDENS MALL, DROP OFF, PROCEED TO MOROKA POLICE STATION, DROP OFF ALONG THE ROAD, PROCEED TO PIMVILLE, DROP OFF, PROCEED TO BARAGWANATH TAXI RANK, DROP OFF AND LOAD AND RETURN THE SAME ROUTE.

- 7.1.1.3 BEKKERSDAL MAIN TAXI RANK KHOMO-EA-HLABA (Origin), VENTERSPOST AND TOWNSHIP PICK UP POINT NEXT TO POST OFFICE (Destination) - GPWRDMGWTS0532(1000141001H100050387)FROM BEKKERSDAL MAIN RANK, LOAD, TURN LEFT INTO KHOMO-EA-HLABA STREET, PROCEED STRAIGHT AND PASS THE R28, TURN RIGHT INTO A ROAD LEADING TO VENTERSPOST, PROCEED AND DROP OFF AT STOP SIGN, TURN RIGHT INTO VENTERSPOST PRIVATE ROAD, PROCEED AND ENTER VENTERSPOST TOWNSHIP TEMPORARY TAXI RANK NEXT TO POST OFFICE, DROP OFF AND LOAD. RETURN BACK THE SAME ROUTE
- 7.1.1.3 BEKKERSDAL MAIN TAXI RANK KHOMO-EA-HLABA (Origin), LERATON HOSPITAL TAXI RANK (Destination) -GPWRDMGWTS0531(1000141001H910050388)FROM BEKKERSDAL MAIN RANK, LOAD, TURN LEFT INTO KHOMO-EA-HLABA STREET, TURN LEFT INTO PANYA-PANYA STREET, PROCEED TO THE NORTH WEST EXIT, TURN RIGHT INTO THE ROAD BETWEEN R28 & R558, THEN STRAIGHT AND TURN LEFT INTO R559. THEN STRAIGHT AND PASS A FOURWAY STOP, AND LEFT INTO LERATONG HOSPITAL MAIN TAXI RANK, DROP OFF AND LOAD. AND RETURN SAME ROUTE
- 7.1.1.3 BEKKERSDAL MAIN TAXI RANK KHOMO-EA-HLABA (Origin), LIBANON MINE TAXI RANK (Destination) -GPWRDMGWTS0513(1001H51001GZ00050376)FROM BEKEKRSDAL MAIN RANK, LOAD, TURN LEFT INTO KHOMO-EA-HLABA STREET, PROCEED TO R28 ROAD,TURN LEFT INTO R28, TURN RIGHT INTO VANDERBIJL STREET, TURN LEFT AND PROCEED OVER THE RAIL-WAY CROSSING,THEN TURN RIGHT AND LEFT THEN PROCEED STRAIGHT AND TURN RIGHT INTO BRIDGES STREET, PROCEED STRAIGHT TO LIBANON MINE TAXI RANK, DROP OFF AND LOAD RETURN USING SAME ROUTE BACK TO BEKKERSDAL

1) AOGPGP0110211 2) DP SHEZI 6411125389083	3) P O BOX 1174, BEKKERSDAL, WESTONARIA, 1780
4	GREATER WESTONARIA TRANSPORT SERVICES
4) not available New OL	5) 1 x 13 (Seating)
6)	Gazette Number: WR30 (18 Apr 2012)

7.1.) Proposed List of Routes

- 7.1.1.) Minibus taxi-type service
- 7.1.1.1. BEKKERSDAL MAIN TAXI RANK KHOMO-EA-HLABA (Origin), LERATON HOSPITAL TAXI RANK (Destination) -GPWRDMGWTS0531(1000141001H910050388)FROM BEKKERSDAL MAIN RANK, LOAD, TURN LEFT INTO KHOMO-EA-HLABA STREET, TURN LEFT INTO PANYA-PANYA STREET, PROCEED TO THE NORTH WEST EXIT, TURN RIGHT INTO THE ROAD BETWEEN R28 & R558, THEN STRAIGHT AND TURN LEFT INTO R559. THEN STRAIGHT AND PASS A FOURWAY STOP, AND LEFT INTO LERATONG HOSPITAL MAIN TAXI RANK, DROP OFF AND LOAD. AND RETURN SAME ROUTE
- 7.1.1.2. BEKKERSDAL MAIN TAXI RANK KHOMO-EA-HLABA (Origin), COOKE 1, 2,3 & DOORNKOP MINE TAXI RANK (Destination) - GPWRDMGWTS0530(1000141001HA10050389)FROM BEKKERSDAL MAIN RANK, LOAD, TURN LEFT INTO KHOMO-EA-HLABA STREET, TURN LEFT INTO PANYA-PANYA STREET, THEN PROCEED TOWARDS THE NORTH-WEST, EXIT INTO THE ROAD BETWEEN R28 & R559, THEN TURN RIGHT INTO COOKE 2 MINE RANK, DROP OFF AND LOAD, PROCEED TO COOKE 3 MINE RANK, DROP OFF AND LOAD,PROCEED TO COOKE 1 MINE RANK, DROP OFF AND LOAD,RETURN BACK TO R559, PROCEED AND TURN LEFT INTO R558, PROCEED AND RETURN THE SAME ROUTE TO BEKKERSDAL
- 7.1.1.3. BEKKERSDAL MAIN TAXI RANK KHOMO-EA-HLABA (Origin), LENASIA & BARA MAIN TAXI RANK (STATRADE ROUTE MALL) (Destination) - GPWRDMGWTS0521(1000141001H200050390)FROM BEKKERSDAL MAIN RANK, RIGHT INTO KHOMO-EA-HLABA STREET, LOAD, THEN TURN LEFT INTO R28, THEN TURN LEFT INTO N12 LEADING TO JOHANNESBURG, THEN TURN RIGHT INTO R558 LEADING TO LENASIA, THEN TURN LEFT AND PROCEED OVER THE RAILWAY CROSSING, PROCEED TO MAIN RANK TRADE ROUTE MALL, DROP OFF, THEN BACK TO N12 LEADING TO JOHANNESBURG, THEN TURN LEFT INTO OLD POTCHEFSTROOM ROAD, STRAIGHT, PASS PROTEA GARDENS MALL, DROP OFF, PROCEED TO MOROKA POLICE STATION, DROP OFF ALONG THE ROAD, PROCEED TO PIMVILLE, DROP OFF, PROCEED TO BARAGWANATH TAXI RANK, DROP OFF AND LOAD AND RETURN THE SAME ROUTE.
- 7.1.1.4. BEKKERSDAL MAIN TAXI RANK KHOMO-EA-HLABA (Origin), WESTERN AREAS MINE MAIN TAXI RANK (Destination) - GPWRDMGWTS0517(1000141001GV00050391)FROM BEKKERSDAL MAIN RANK KHOMO-EA-HLABA STREET, LOAD,TURN LEFT INTO R28 PROCEED, PROCEED PAST SIMUNYE SETTLEMENT, PROCEED TO FOUR WAY STOP, DROP OFF AND LOAD THEN TURN LEFT INTO N12, THEN TURN RIGHT INTO A PRIVATE ROAD LEADING STRAIGHT TO WESTERN AREAS MINE TAXI RANK, DROP OFF AND LOAD

AND RETURN THE SAME ROUTE

7.1.1.5. BEKKERSDAL MAIN TAXI RANK KHOMO-EA-HLABA (Origin), WESTONARIA MAIN TAXI RANK (EDWARD STREET) (Destination) - GPWRDMGWTS0505(1000141001GU00050392)FROM BEKKERSDAL MAIN TAXI RANK, LOAD, TURN RIGHT INTO KHOMO-EA-HLABA STREET, PROCEED AND TURN LEFT INTO R28, PROCEED AND TURN RIGHT INTO VAN DER BEIJL STREET. DROP OFF AND PICK UP, PROCEED TO GRINAKER, DROP OFF AND PICK UP, THEN TURN LEFT TO RAILWAY CROSSING, THEN TURN RIGHT INTO INDUSTRIAL AREA INTO DARFCALL STREET, PROCEED AND TURN LEFT INTO EDWARD AVENUE, PROCEED AND TURN RIGHT INTO THE WESTONARIA EDWARD STREET TAXI RANK. DROP OFF AND LOAD.

RETURN THE SAM EROUTE

ALTERNATIVELY: FROM R28, DROP OFF AT REAKAGA ROAD, PROCEED AND TURN BACK INTO EDWARD STREET, PROCEED ON EDWARD AND DROP OFF ALONG THE ROAD, PROCEED UNTIL YOU EBTER THE WESTONARION EDWARD STREET TAXI RANK

- 7.1.1.6. BEKKERSDAL MAIN TAXI RANK KHOMO-EA-HLABA (Origin), CARLETONVILLE MAIN TAXI RANK (Destination) -GPWRDMGWTS0529(10001410000M10050393)FROM BEKKERSDAL TAXI RANK ON KHOMO-EA-HLABA STREET, LOAD, TURN LEFT INTO R28, PROCEED PAST SIMUNYE SETTLEMENT UNTIL FOURWAY STOP (JOHANNESBURG-POTCHEFSTROOM). TURN RIGHT INTO N12 WEST, PROCEED AND TURN RIGHT INTO R501, PROCEED TO COROBRICK, DROP OFF, PROCEED TO EAST-DRIEFONTEIN ROAD, DROP OFF, PROCEED TO WEST-DRIEFONTEIN ROAD, DROP OFF, PROCEED TO FOURWAY STOP, TURN RIGHT INTO AGNEW ROAD, PROCEED OVER RAILWAY LINE INTO AGATE STREET, PROCEED PASS ANNAN ROAD, THEN TURN INTO ONXY AVENUE, AND THEN TURN LEFT INTO CARLETONVILLE TAXI RANK, DROP OFF AND LOAD AND BACK THE SAME ROUTE
- 7.1.1.7. BEKKERSDAL MAIN TAXI RANK KHOMO-EA-HLABA (Origin), JOHANNESBURG WANDERES MAIN RANK (Destination) - GPWRDMGWTS0524(1000141001H600050394)FROM BEKKERSDAL TAXI RANK, LOAD, PROCEED INTO KHOMO-EA-HLABA STREET, PROCEED PASS BEKKERSDAL WEST CLINIC UNTIL STOP SIGN, TURN RIGHT INTO R28. AT THE FOUR-WAY STOP, TURN LEFT INTO N12, PROCEED PASS ZUURBEKOM GARAGE, DROP OFF AND PICK UP, PROCEED TO LENZ N12 ROBOT, DROP OFF ALONG THE ROAD, PROCEED PASS THE SOWETO TURN-OFF, PROCEED ON N12, TURN LEFT INTO M2 EAST AND THEN TURN INTO RISSIK STREET. TURN RIGHT INTO BREE STREET AND THEN TURN LEFT INTO WANDERERS STREET, PROCEED AND ENTER WANDERES TAXI RANK. DROP OFF AND LOAD AND BACK THE SAME ROUTE.
- 7.1.1.8. BEKKERSDAL MAIN TAXI RANK KHOMO-EA-HLABA (Origin), MACHAENENG TAXI RANK (Destination) -GPWRDMGWTS0547(1000141001H800050395)FROM BEKKERSDAL TAXI RANK, LOAD, TURN LEFT INTO KHOMO-EA-HLABA STREET, PROCEED AND TURN LEFT INTO R28 TO VEREENIGING, PROCEED AND PASS THE JHB-POTCH FOUR-WAY STOP. PROCEED ON R28 AND TURN LEFT INTO GOLDEN HIGHWAY, AND TURN RIGHT INTO EVATON. COLLECT HAWKERS FROM THE FOLLOWING ADDRESS – 293 AVENDAL RD, 276 BATES ROAD, 293 WEST ROAD, 380 AVONDAL ROAD, 277 AVONDAL RD BACK THE SAME ROUTE
- 7.1.1.9. WESTONARIA MAIN TAXI RANK (FORGES STREET) (Origin), RANDFONTEIN STATION MAIN TAXI RANK (Destination) - GPWRDMGWTS0501(1001GT1001G110050397)FROM WESTONARIA FORBES STREET MAIN TAXI RANK, LOAD, PROCEED INTO FORBES STREET, PROCEED INTO BOTHA STREET, PROCEED TO EDWARD STREET, PROCEED INTO R28, DROP-OFF AND LOAD NEXT TO SEGAETSHO ROAD, PROCEED TO NGQONYELA STREET, DROP -OFF AND PICK UP, PROCEED TO FOUR WAYS STOP, DROP OFF, PROCEED TO RANDFONTEIN MAIN REEF ROAD AND THEN TURN LEFT INTO TWEEDE STREET, TURN RIGHT INTO VILLAGE STREET, DROP OFF, PROCEED TO SUTHERLAND STREET, TURN RIGHT INTO RANDFONTEIN STATION MAIN TAXI RANK, DROP OFF AND LOAD. RETURN THE SAME ROUTE
- 7.1.1.1 BEKKERSDAL MAIN TAXI RANK KHOMO-EA-HLABA (Origin), RANDFONTEIN STATION MAIN TAXI RANK (Destination) - GPWRDMGWTS0525(1000141001G110050398)FROM KHOMO-EA-HLABA STREET, LOAD, TURN RIGHT INTO R28 TO RANDFONTEIN, PROCEED TO PELZVALLEY ROAD, DROP OFF AND PICK UP ALONG THE ROAD, PROCEED TO SEGAETSHO ROAD, DROP OFF AND PICK UP, PROCEED TO NGQONYELA STREET, DROP OFF AND PICK UP, PROCEED TO FOUR WAY STOP, DROP OFF, PROCEED TO RANDFONTEIN MAIN REEF ROAD, TURN LEFT INTO TWEEDE STREET, AND TURN RIGHT INTO VILLAGE STREET, DROP OFF, PROCEED TO SUTHERLAND STREET, TURN LEFT AND ENTER RANDFONTEIN STATION MAIN TAXI RANK, DROP OFF AND LOAD AND RETURN SAME ROUTE.
- 7.1.1.1 WESTONARIA MAIN TAXI RANK (DAVIES STREET) (Origin), LEEUDOORN MINE TAXI RANK (Destination) -

GPWRDMGWTS0512(1000VO1001GY00050399)FROM WESTONARIA DAVIES STREET MAIN RANK, LOAD, TURN LEFT INTO PRESIDENT STEIN STREET, PROCEED AND TURN RIGHT INTO VAN BIEBEEK STREET, TURN RIGHT INTO JAN BLIGNAUT ROAD, PROCEED AND JOIN N12 LEADING TO POTCEFSTROOM, THEN TURN LEFT INTO A PRIVATE ROAD, DROP OFF AND LOAD, PROCEED PASS GLENHARVIE, THEN TURN RIGHT INTO A PRIVATE ROAD LEADING TO LEEUDORN MINE TAXI RANK, DROP OFF AND LOAD AND RETURN THE SAME ROUTE

- 7.1.1.1 WESTONARIA MAIN TAXI RANK (DAVIES STREET) (Origin), POORTJIE MAIN TAXI RANK (Destination) -GPWRDMGWTS0515(1000VO1001H000050400)FROM WESTONARIA DAVIES STREET RANK, LOAD, PROCEED INTO PRESIDENT STREET, PROCEED INTO NEPTUNUS STREET, THEN TURN RIGHT INTO R28, PROCEED PASS FOUR WAY STOP, ALONG R28 DROP OFF, PROCEED TO ENGEN GARAGE DROP OFF AND PICK UP, PROCEED TO JACHFONTEIN, DROP OFF AND PICK UP, PROCEED AND TURN LEFT INTO A ROAD LEADING TO POORTJIE MAIN RANK, DROP OFF AND LOAD AND RETURN THE SAME ROUTE
- 7.1.1.1 BEKKERSDAL MAIN TAXI RANK KHOMO-EA-HLABA (Origin), WESTERN AREAS MINE MAIN TAXI RANK (Destination) - GPWRDMGWTS0538(1000VO1001GV00050401)FROM BEKKERSDAL MAIN TAXI RANK, LOAD, TURN LEFT INTO KHOMO-EA-HLABA STREET, TURN LEFT INTO R28, PROCEED PAST SIMUNYE SETTLEMENT, TURN LEFT INTO N12, THEN TURN RIGHT INTO PRIVATE ROAD LEADING TO WESTERN AREAS MINE TAXI RANK, DROP OFF AND LOAD. AND RETURN THE SAME ROUTE
- 7.1.1.1 WESTONARIA MAIN TAXI RANK (DAVIES STREET) (Origin), ELISBURG MINE TAXI RANK (Destination) -GPWRDMGWTS0509(1000VO1001GW00050402)FROM WESTONARIA DAVIES STREET RANK, LOAD, PROCEED INTO PRESIDENT STREET, PROCEED INTO VAN RIEB® ECK STREET, PROCEED INTO NEPTUNUS STREET, THEN TURN RIGHT INTO R28, PROCEED PASS FOUR WAY STOP, DROP OFF AND PICK UP ALONG R28, PROCEED INTO R28 ROAD LEADING TO VEREENIGING, THEN TURN RIGHT INTO A PRIVATE ROAD PASSING HILLSHAVEN, DROP OFF AND PICK UP, THEN PROCEED INTO D1520 ROAD, TURN LEFT INTO A PRIVATE ROAD LEADING TO ELISBURG MINE TAXI RANK. DROP OFF AND LOAD AND RETURN THE SAME ROUTE.
- 7.1.1.1 WESTONARIA MAIN TAXI RANK (DAVIES STREET) (Origin), LENASIA & BARA STATION MAIN TAXI RANK (TRADE ROUTE MALL) (Destination) - GPWRDMGWTS0522(1000VO1001H300050403)FROM WESTONARIA DAVIES STREET RANK, LOAD, PROCEED INTO PRESIDENT STREET, PROCEED INTO VAN RIEBEECK STREET, PROCEED INTO NEPUTUNUS STREET, TURN RIGHT INTO R28, THEN LEFT INTO N12, PROCEED TO ZUURBEKOM GARAGE, DROP OFF AND LOAD, PROCEED INTO R558, LEADING TO LENASIA, PROCEED OVER THE RAILWAY CROSSING, PROCEED TO TRADE ROUTE MALL MAIN RANK, DROP OFF BACK, RETURN BACK TO N12 LEADING TO JOHANNESBURG, THEN TURN LEFT INTO OLD POTCHEFSTROOM ROAD, PROCEED TO PROTEA GARDEN MALL, DROP OFF, PROCEED TO MOROKA POLICE STATION, DROP OFF ALONG THE ROAD, PROCEED TO PIMVILLE, DROP OFF ALONG THE ROAD, PROCEED TO BARAGWANATH TAXI RANK, DROP OFF AND LOAD.

AND RETURN THE SAME ROUTE

- 7.1.1.1 WESTONARIA MAIN TAXI RANK (DAVIES STREET) (Origin), KLOOF MINE TAXI RANK (Destination) -GPWRDMGWTS0510(1000VO1001GX00050404)FROM WESTONARIA DAVIES STREET TAXI RANK, LOAD, TURN LEFT INTO PRESIDENT STYN STREET, TURN RIGHT INTO VAN RIEBEECK STREET, TURN RIGHT INTO JAN BLIGNAUT STREET, THEN TURN RIGHT INTO N12 LEADING TO POTCHEFSTROOM, THEN TURN LEFT INTO A PRIVATE ROAD, DROP OFF AND PICK UP, TURN LEFT INTO BURNSKLOOF DRIVE, DROP OFF NEXT TO TOTAL GARAGE, PROCEED AND TURN LEFT INTO WATERKLOOF STREET, PROCEED PASS FOURWAY STOP, TURN RIGHT INTO BLOMSKLOOF DRIVE, PROCEED AND DROP OFF AND PICK UP AT SPAR, PROCEED AND TURN RIGHT INTO BLOMSKLOOF STREET, DROP OFF, PROCEED AND TURN LEFT INTO PROTEA AVENUE, DROP OFF, TURN BACK AT PINE STREET AND RETURN ALONG PROTEA AVENUE, TURN LEFT INTO GLENHARVIE ROAD, PROCEED PASS KLOOF MINE MAIN OFFICES, PROCEED AND TURN LEFT NTO THE KLOOF OLD POST OFFICES, PROCEED AND TURN RIGHT INTO THE MINE MAIN GATE, PROCEED INTO THE MINE TAXI RANK, DROP OFF AND LOAD.RETURN THE SAME ROUTE
- 7.1.1.1 WESTONARIA MAIN TAXI RANK (EDWARD STREET) (Origin), COOKE 3 MINE TAXI RANK (Destination) -GPWRDMGWTS0527(1001GU1001HB10050405)FROM WESTONARIA EDWARD STREET MAIN TAXI RANK, LOAD, TURN RIGHT FORBES STREET, PROCEED AND TURN LEFT INTO VAN REEBIEK STREET, TURN LEFT INTO NEPTUNUS STREET, TURN RIGHT INTO R28, TURN LEFT INTO N12, PROCEED PASS SIMUNYE EXT 4, TURN LEFT INTO COOK SECTION PRIVATE RD, PROCEED ACROSS RAILWAY LINE, PROCEED AND ENTER COOK 3 MINE TAXI RANK, DROP OFF AND LOAD. RETURN THE SAME ROUTE
- 7.1.1.1 WESTONARIA MAIN TAXI RANK (DAVIES STREET) (Origin), VENTERSPOST AND TOWNSHIP PICK UP POINT NEXT TO POST OFFICE (Destination) - GPWRDMGWTS0520(1001GU1001H100050406)FROM WESTONARIA

FORBES RANK, LOAD, TURN LEFT INTO FORBES STREET, THEN LEFT INTO CONDRINGTON STREET, THEN RIGHT OVER THE RAILWAY CROSSING, PROCEED AND TURN LEFT INTO VANDERBIJL STREET, PROCEED STRAIGHT TO VENTERPOST MINE, DROP OFF AND LOAD, THEN PROCEED TO VENTERPOST TOWNSHIP, DROP OFF AND LOAD. AND RETURN THE SAME ROUTE.

- 7.1.1.1 WESTONARIA MAIN TAXI RANK (DAVIES STREET) (Origin), RANDFONTEIN STATION MAIN TAXI RANK (Destination) - GPWRDMGWTS0526(1001GT1001G110050407)FROM FORBES STREET TAXI RANK, LOAD, PROCEED INTO FORBES STREET, PROCEED INTO BOTHA STREET, PROCEED UP TO EDWARDS STREET, TURN RIGHT INTO R28, PROCEED TO PEZVALLEY ROAD, DROP OFF, PROCEED TO SEGAETSHO ROAD DROP OFF, PROCEED TO NGQONYELA STREET, DROP OFF, PROCEED TO FOUR-WAY STOP, DROP OFF, PROCEED TO MAIN REEF ROAD IN RANDFONTEIN, TURN LEFT INTO TWEEDE STREET, TURN RIGHT INTO VILLAGE STREET, DROP OFF, PROCEED TO SUTHERLAND STREET, TURN LEFT INTO RANDFONTEIN STATION TAXI RANK, DROP OFF AND LOAD AND RETURN THE SAME ROUTE.
- 7.1.1.2 BEKKERSDAL MAIN TAXI RANK KHOMO-EA-HLABA (Origin), LEEUDOORN MINE TAXI RANK (Destination) -GPWRDMGWTS0511(1001H51001GY00051613)FROM BEKKERSDAL MAIN TAXI RANK, LOAD, TURN RIGHT INTO KHOMO-EA-HLABA STREET, PROCEED TO R28 ROAD, TURN LEFT INTO R28, THEN TURN RIGHT INTO N12, LEADING TO POTCHEFSTROOM, THEN TURN LEFT INTO A PRIVATE ROAD, DROP OFF AND LOAD, PROCEED PASS GLENHARVIE, THEN TURN RIGHT INTO A PRIVATE ROAD LEADING TO LEEUDORN MINE TAXI RANK DROP OFF AND LOAD AND RETURN THE SAME ROUTE.
- 7.1.1.2 WESTONARIA MAIN TAXI RANK (DAVIES STREET) (Origin), LIBANON MINE TAXI RANK (Destination) -GPWRDMGWTS0514(1000VO1001GZ00051614)FROM WESTONARIA DAVIES STREET TAXI RANK, LOAD, TURN LEFT INTO PRESIDENT STYN STREET, TURN RIGHT INTO BOTHA STREET WHICH JOINS BRIDGES STREET, THEN PROCEED STRAIGHT TO LIBANON MINE TAXI RANK. DROP OFF AND LOAD. AND RETURN THE SAME ROUTE
- 7.1.1.2 WESTONARIA MAIN TAXI RANK (DAVIES STREET) (Origin), CARLETONVILLE MAIN TAXI RANK (Destination) -GPWRDMGWTS0528(1000VO10000M10051617)FROM DAVIES STREET TAXI RANK, LOAD, PROCEED INTO ALLEN STREET, TURN RIGHT INTO BOTHA STREET, TURN LEFT INTO LIBANON GOLD MINE PRIVATE ROAD, THEN TURN RIGHT INTO N12 (JOHANNESBURG-POTCHEFSTROOM ROAD), THEN TURN RIGHT INTO R501, PROCEED PASS COROBRICK, DROP OFF, PROCEED TO EAST-DRIEFONTEIN ROAD, DROP OFF, PROCEED TO WEST-DRIEFONTEIN ROAD, DROP OFF, PROCEED TO FOUR WAY STOP, TURN INTO AGNEW STREET, PROCEED OVER RAILWAY LINE INTO AGATE STREET, PROCEED PASS ANNAN ROAD, THEN TURN INTO ONYX AVENUE, THEN TURN LEFT INTO CARLETONVILLE TAXI RANK, DROP OFF AND LOAD. AND BACK SAME ROUTE.
- 7.1.1.2 BEKKERSDAL MAIN TAXI RANK KHOMO-EA-HLABA (Origin), LIBANON MINE TAXI RANK (Destination) -GPWRDMGWTS0513(1001H51001GZ00050376)FROM BEKEKRSDAL MAIN RANK, LOAD, TURN LEFT INTO KHOMO-EA-HLABA STREET, PROCEED TO R28 ROAD,TURN LEFT INTO R28, TURN RIGHT INTO VANDERBIJL STREET, TURN LEFT AND PROCEED OVER THE RAIL-WAY CROSSING,THEN TURN RIGHT AND LEFT THEN PROCEED STRAIGHT AND TURN RIGHT INTO BRIDGES STREET, PROCEED STRAIGHT TO LIBANON MINE TAXI RANK, DROP OFF AND LOAD RETURN USING SAME ROUTE BACK TO BEKKERSDAL
- 7.1.1.2 BEKKERSDAL MAIN TAXI RANK KHOMO-EA-HLABA (Origin), POORTJIE MAIN TAXI RANK (Destination) -GWRDMGWTS0539(1001H51001H000050377)FROM BEKKERSDAL KHOMO-EA-HLABA TAXI RANK, LOAD, TURN LEFT INTO KHOMO-EA-HLABA STREET, PROCEED AND TURN LEFT INTO R28, PROCEED PASS FOURWAY STOP (JHB-POTCH), PROCEED ON R28 AND ENTER POORTJIE MAIN TAXI RANK, DROP OFF AND LOAD AND BACK USING SAME ROUTE TO BEKKERSDAL VIA WESTONARIA
- 7.1.1.2 BEKKERSDAL MAIN TAXI RANK KHOMO-EA-HLABA (Origin), KLOOF MINE TAXI RANK (Destination) -GPWRDMGWTS0519(1001H51001GX00050378)FROM BEKKERSDAL MAIN RANK INTO KHOMO-EA-HLABA STREET, LOAD, TURN LEFT INTO R28, PROCEED PAST SIMUNYE SETTLEMENT INTO FOURWAY STOP, THEN TURN RIGHT INTO N12, PROCEED TILL PROTEA, DROP OFF AND LOAD ALONG THE ROAD, PROCEED TILL LIBANON PRIVATE ROAD, DROP OFF AND PICK UP ALONG THE ROAD, PROCEED AND TURN LEFT INTO GLENHARVIE PRIVATE ROAD, PROCEED AND TURN LEFT INTO BARNSKLOOF DRIVE, DROP OFF AND PICK UP NEXT TO TOTAL GARAGE, PROCEED AND DROP OFF ALONG THE ROAD TILL STOP SIGN, THEN TURN LEFT INTO WATERSKLOOF STREET, PROCEED PASSING FOUR-WAY STOP, TURN RIGHT INTO BLOMSKLOOF STREET, DROP OFF AND PICK UP AT SPAR, PROCEED AND TURN RIGHT INTO DEVILLIERS KLOOF STREET, DROP OFF AND PICK UP TILL T-JUNCTION, TURN LEFT INTO PROTEA STREET, PROCEED AND DROP OFF AND PICK UP NEXT TO TOLE STREET AND RETURN THE SAME ROUTE, TURN LEFT INTO GLENHARVIE/KLOOF PRIVATE ROAD, PROCEED PASS KLOOF MINE OFFICES, DROP OFF AND PICK UP ALONG THE ROAD, PROCEED TO THREE WAY STOP AND TURN LEFT INTO KLOOF MINE TAXI RANK, DROP OFF AND LOAD AND BACK THE SAME ROUTE.

- 7.1.1.2 BEKKERSDAL MAIN TAXI RANK KHOMO-EA-HLABA (Origin), ELISBURG MINE TAXI RANK (Destination) -GPWRDMGWTS0518(1000141001GW00050379)FROM BEKKERSDAL MAIN RANK INTO KHOMO-EA-HLABA STREET, LOAD; PROCEED TO R28 ROAD, TURN LEFT INTO R28, THEN PROCEED STRAIGHT AND CROSS THE FOUR WAY STOP, DROP OFF AND PICK UP, THEN TURN RIGHT INTO A ROAD WHICH PASSES HILLSHAVEN, THEN TURN LEFT INTO A ROAD LEADING TOWARD THE MINE AND TURN LEFT INTO A PRIVATE MINE ROAD LEADING TO ELISBURG MINE RANK AND RETURN THE SAME ROUTE
- 7.1.1.2 BEKKERSDAL MAIN TAXI RANK KHOMO-EA-HLABA (Origin), POORTJIE MAIN TAXI RANK (Destination) -GPWRDMGWTS0516(1000141001H000050380)FROM BEKKERSDAL MAIN RANK KHOMO-EA-HLABA STREET, LOAD, TURN LEFT INTO R28, PROCEED PAST SIMUNYE SETTLEMENT, PROCEED PASS FOUR WAY STOP, PROCEED ALONG R28 TO ENGEN GARAGE, DROP OFF AND PICK UP, THEN PROCEED STRAIGHT ALONG A ROAD LEADING TO VEREENIGING THEN TURN LEFT INTO A ROAD LEADING TO POORTJIE TAXI RANK, DROP OFF AND LOAD AND RETURN THE SAME ROUTE.
- 7.1.1.2 WESTONARIA MAIN TAXI RANK (DAVIES STREET) (Origin), WESTERN AREAS MINE MAIN TAXI RANK (Destination) - GPWRDMGWTS0508(1000141001GV00050381)FROM WESTONARIA DAVIES STREET RANK, LOAD, PROCEED INTO PRESIDENT STREET, PROCEED INTO VAN RIEBECK STREET, PROCEED INTO NEPTUNUS STREET, THEN TURN RIGHT INTO R28, PROCEED AND TURN LEFT INTO N12, THEN TURN RIGHT INTO A PRIVATE ROAD LEADING STRAIGHT TO WESTERN AREAS MINE TAXI RANK, DROP OFF AND LOAD AND RETURN THE SAME ROUTE.
- 7.1.1.2 BEKKERSDAL MAIN TAXI RANK KHOMO-EA-HLABA (Origin), LEEUDOORN MINE TAXI RANK (Destination) -GPWRDMGWTS0533(1000141001GY00050382)FROM BEKKERSDAL MAIN RANK, LOAD, TURN LEFT INTO KHOMO-EA-HLABA STREET, PROCEED AND TURN LEFT INTO R28, THEN TURN RIGHT INTO N12, TURN LEFT INTO PRIVATE ROAD PASSING GLENHARVIE, THEN TURN RIGHT INTO LEEUDORN MINE TAXI RANK, DROP OFF AND LOAD. AND RETURN SAME ROUTE
- 7.1.1.3 BEKKERSDAL MAIN TAXI RANK KHOMO-EA-HLABA (Origin), LIBANON MINE TAXI RANK (Destination) -GPWRDMGWTS0534(1000141001GZ00050383)FROM BEKEKRSDAL MAIN RANK, LOAD, TURN LEFT INTO KHOMO-EA-HLABA STREET, PROCEED AND TURN LEFT INTO R28, TURN RIGHT INTO VANDERBIJL STREET, TURN LEFT AND PROCEED OVER RAILWAY LINE, TURN RIGHT INTO BRIDGES STREET, THEN PROCEED STRAIGHT TO LIBANON MINE TAXI RANK, DROP OFF AND LOAD RETURN USING SAME ROUTE BACK TO BEKKERSDAL
- 7.1.1.3 BEKKERSDAL MAIN TAXI RANK KHOMO-EA-HLABA (Origin), KLOOF MINE TAXI RANK (Destination) -GWRDMGWTS0536(1000141001GX00050384)FROM BEKKERSDAL MAIN RANK, LOAD, TURN LEFT INTO KHOMO-EA-HLABA STREET, PROCEED AND TURN LEFT INTO R28, TURN RIGHT INTO N12, THEN TURN LEFT INTO ROAD PASSING GLENHARVIE, THEN TURN LEFT INTO PRIVATE ROAD LEADING STRAIGHT TO KLOOF MINE TAXI RANK, DROP OFF AND LOAD AND RETURN BACK SAME ROUTE
- 7.1.1.3 BEKKERSDAL MAIN TAXI RANK KHOMO-EA-HLABA (Origin), CARLETONVILLE MAIN TAXI RANK (Destination) -GPWRDMGWTS0535(10001410000M10050385)FROM BEKKERSDAL MAIN RANK, LOAD, TURN LEFT INTO KHOMO-EA-HLABA STREET, PROCEED AND TURN LEFT INTO R28, PROCEED TILL FOUR-WAY STOP (JHB-POTCH), TURN RIGHT INTO N12 WEST, PROCEED AND TURN RIGHT INTO R501, PROCEED UNTIL FOUR-WAY STOP, TURN RIGHT INTO ADNEW STREET, PROCEED OVER RAILWAY LINE INTO AGATE STREET, PROCEED ACROSS ANNAN ROAD, PROCEED INTO ONXY AVENUE, THEN TURN LEFT INTO CARLETONVILLE TAXI RANK, DROP OFF AND LOAD AND BACK THE SAME ROUTE
- 7.1.1.3 BEKKERSDAL MAIN TAXI RANK KHOMO-EA-HLABA (Origin), ELISBURG MINE TAXI RANK (Destination) -GPWRDMGWTS0537(1000141001GW00050386)FROM BEKKERSDAL MAIN RANK, LOAD, TURN LEFT INTO KHOMO-EA-HLABA STREET, PROCEED AND TURN LEFT INTO R28,TURN RIGHT INTO N12, PROCEED STRAIGHT UNTIL TURNING RIGHT INTO ROAD PASSING HILLSHAVEN, TURN LEFT INTO ROAD LEADING TO ELISBURG MINE TAXI RANK, DROP OFF AND LOAD AND RETURN BACK TO BEKKERSDAL PASS WESTONARIA
- 7.1.1.3 BEKKERSDAL MAIN TAXI RANK KHOMO-EA-HLABA (Origin), VENTERSPOST AND TOWNSHIP PICK UP POINT NEXT TO POST OFFICE (Destination) - GPWRDMGWTS0532(1000141001H100050387)FROM BEKKERSDAL MAIN RANK, LOAD, TURN LEFT INTO KHOMO-EA-HLABA STREET, PROCEED STRAIGHT AND PASS THE R28, TURN RIGHT INTO A ROAD LEADING TO VENTERSPOST, PROCEED AND DROP OFF AT STOP SIGN, TURN RIGHT 14

INTO VENTERSPOST PRIVATE ROAD, PROCEED AND ENTER VENTERSPOST TOWNSHIP TEMPORARY TAXI RANK NEXT TO POST OFFICE, DROP OFF AND LOAD. RETURN BACK THE SAME ROUTE

1) AOGPGP0110211 2) CA `XINZI 5103145668080 5	3) P 26 SPOKE TOWN, BEKKERSDAL, WESTONARIA, 1780 GREATER WESTONARIA TRANSPORT SERVICES
 4) not available New OL 6) 	5) 1 x 14 (Seating) Gazette Number: WR30 (18 Apr 2012)
7.1.) Proposed List of Routes7.1.1.) Minibus taxi-type service	

- 7.1.1.1. BEKKERSDAL MAIN TAXI RANK KHOMO-EA-HLABA (Origin), LIBANON MINE TAXI RANK (Destination) -GPWRDMGWTS0534(1000141001GZ00050383)FROM BEKEKRSDAL MAIN RANK, LOAD, TURN LEFT INTO KHOMO-EA-HLABA STREET, PROCEED AND TURN LEFT INTO R28, TURN RIGHT INTO VANDERBIJL STREET, TURN LEFT AND PROCEED OVER RAILWAY LINE, TURN RIGHT INTO BRIDGES STREET, THEN PROCEED STRAIGHT TO LIBANON MINE TAXI RANK, DROP OFF AND LOAD RETURN USING SAME ROUTE BACK TO BEKKERSDAL
- 7.1.1.2. BEKKERSDAL MAIN TAXI RANK KHOMO-EA-HLABA (Origin), CARLETONVILLE MAIN TAXI RANK (Destination) -GPWRDMGWTS0535(10001410000M10050385)FROM BEKKERSDAL MAIN RANK, LOAD, TURN LEFT INTO KHOMO-EA-HLABA STREET, PROCEED AND TURN LEFT INTO R28, PROCEED TILL FOUR-WAY STOP (JHB-POTCH), TURN RIGHT INTO N12 WEST, PROCEED AND TURN RIGHT INTO R501, PROCEED UNTIL FOUR-WAY STOP, TURN RIGHT INTO ADNEW STREET, PROCEED OVER RAILWAY LINE INTO AGATE STREET, PROCEED ACROSS ANNAN ROAD, PROCEED INTO ONXY AVENUE, THEN TURN LEFT INTO CARLETONVILLE TAXI RANK, DROP OFF AND LOAD AND BACK THE SAME ROUTE
- 7.1.1.3. BEKKERSDAL MAIN TAXI RANK KHOMO-EA-HLABA (Origin), ELISBURG MINE TAXI RANK (Destination) -GPWRDMGWTS0537(1000141001GW00050386)FROM BEKKERSDAL MAIN RANK, LOAD, TURN LEFT INTO KHOMO-EA-HLABA STREET, PROCEED AND TURN LEFT INTO R28,TURN RIGHT INTO N12, PROCEED STRAIGHT UNTIL TURNING RIGHT INTO ROAD PASSING HILLSHAVEN, TURN LEFT INTO ROAD LEADING TO ELISBURG MINE TAXI RANK, DROP OFF AND LOAD AND RETURN BACK TO BEKKERSDAL PASS WESTONARIA
- 7.1.1.4. BEKKERSDAL MAIN TAXI RANK KHOMO-EA-HLABA (Origin), LEEUDOORN MINE TAXI RANK (Destination) -GPWRDMGWTS0533(1000141001GY00050382)FROM BEKKERSDAL MAIN RANK, LOAD, TURN LEFT INTO KHOMO-EA-HLABA STREET, PROCEED AND TURN LEFT INTO R28, THEN TURN RIGHT INTO N12, TURN LEFT INTO PRIVATE ROAD PASSING GLENHARVIE, THEN TURN RIGHT INTO LEEUDORN MINE TAXI RANK, DROP OFF AND LOAD. AND RETURN SAME ROUTE
- 7.1.1.5. BEKKERSDAL MAIN TAXI RANK KHOMO-EA-HLABA (Origin), KLOOF MINE TAXI RANK (Destination) -GWRDMGWTS0536(1000141001GX00050384)FROM BEKKERSDAL MAIN RANK, LOAD, TURN LEFT INTO KHOMO-EA-HLABA STREET, PROCEED AND TURN LEFT INTO R28, TURN RIGHT INTO N12, THEN TURN LEFT INTO ROAD PASSING GLENHARVIE, THEN TURN LEFT INTO PRIVATE ROAD LEADING STRAIGHT TO KLOOF MINE TAXI RANK, DROP OFF AND LOAD AND RETURN BACK SAME ROUTE
- 7.1.1.6. BEKKERSDAL MAIN TAXI RANK KHOMO-EA-HLABA (Origin), POORTJIE MAIN TAXI RANK (Destination) -GPWRDMGWTS0516(1000141001H000050380)FROM BEKKERSDAL MAIN RANK KHOMO-EA-HLABA STREET, LOAD, TURN LEFT INTO R28, PROCEED PAST SIMUNYE SETTLEMENT, PROCEED PASS FOUR WAY STOP, PROCEED ALONG R28 TO ENGEN GARAGE, DROP OFF AND PICK UP, THEN PROCEED STRAIGHT ALONG A ROAD LEADING TO VEREENIGING THEN TURN LEFT INTO A ROAD LEADING TO POORTJIE TAXI RANK, DROP OFF AND LOAD AND RETURN THE SAME ROUTE.
- 7.1.1.7. BEKKERSDAL MAIN TAXI RANK KHOMO-EA-HLABA (Origin), ELISBURG MINE TAXI RANK (Destination) -GPWRDMGWTS0518(1000141001GW00050379)FROM BEKKERSDAL MAIN RANK INTO KHOMO-EA-HLABA STREET, LOAD; PROCEED TO R28 ROAD, TURN LEFT INTO R28, THEN PROCEED STRAIGHT AND CROSS THE FOUR WAY STOP, DROP OFF AND PICK UP, THEN TURN RIGHT INTO A ROAD WHICH PASSES HILLSHAVEN, THEN TURN LEFT INTO A ROAD LEADING TOWARD THE MINE AND TURN LEFT INTO A PRIVATE MINE ROAD LEADING TO ELISBURG MINE RANK AND RETURN THE SAME ROUTE

- 7.1.1.8. WESTONARIA MAIN TAXI RANK (DAVIES STREET) (Origin), WESTERN AREAS MINE MAIN TAXI RANK (Destination) - GPWRDMGWTS0508(1000141001GV00050381)FROM WESTONARIA DAVIES STREET RANK, LOAD, PROCEED INTO PRESIDENT STREET, PROCEED INTO VAN RIEBECK STREET, PROCEED INTO NEPTUNUS STREET, THEN TURN RIGHT INTO R28, PROCEED AND TURN LEFT INTO N12, THEN TURN RIGHT INTO A PRIVATE ROAD LEADING STRAIGHT TO WESTERN AREAS MINE TAXI RANK, DROP OFF AND LOAD AND RETURN THE SAME ROUTE.
- 7.1.1.9. BEKKERSDAL MAIN TAXI RANK KHOMO-EA-HLABA (Origin), KLOOF MINE TAXI RANK (Destination) -GPWRDMGWTS0519(1001H51001GX00050378)FROM BEKKERSDAL MAIN RANK INTO KHOMO-EA-HLABA STREET, LOAD, TURN LEFT INTO R28, PROCEED PAST SIMUNYE SETTLEMENT INTO FOURWAY STOP, THEN TURN RIGHT INTO N12, PROCEED TILL PROTEA, DROP OFF AND LOAD ALONG THE ROAD, PROCEED TILL LIBANON PRIVATE ROAD, DROP OFF AND PICK UP ALONG THE ROAD, PROCEED AND TURN LEFT INTO GLENHARVIE PRIVATE ROAD, PROCEED AND TURN LEFT INTO BARNSKLOOF DRIVE, DROP OFF AND PICK UP NEXT TO TOTAL GARAGE, PROCEED AND DROP OFF ALONG THE ROAD TILL STOP SIGN, THEN TURN LEFT INTO WATERSKLOOF STREET, PROCEED PASSING FOUR-WAY STOP, TURN RIGHT INTO BLOMSKLOOF STREET, DROP OFF AND PICK UP AT SPAR, PROCEED AND TURN RIGHT INTO BLOMSKLOOF STREET, DROP OFF AND PICK UP TILL T-JUNCTION, TURN LEFT INTO PROTEA STREET, PROCEED AND DROP OFF/PICK UP TILL PINE STREET AND RETURN THE SAME ROUTE, TURN LEFT INTO GLENHARVIE/KLOOF PRIVATE ROAD, PROCEED PASS KLOOF MINE OFFICES, DROP OFF AND PICK UP ALONG THE ROAD, PROCEED TO THREE WAY STOP AND TURN LEFT INTO KLOOF MINE TAXI RANK, DROP OFF AND LOAD AND BACK THE SAME ROUTE.
- 7.1.1.1 WESTONARIA MAIN TAXI RANK (DAVIES STREET) (Origin), CARLETONVILLE MAIN TAXI RANK (Destination) -GPWRDMGWTS0528(1000VO10000M10051617)FROM DAVIES STREET TAXI RANK, LOAD, PROCEED INTO ALLEN STREET, TURN RIGHT INTO BOTHA STREET, TURN LEFT INTO LIBANON GOLD MINE PRIVATE ROAD, THEN TURN RIGHT INTO N12 (JOHANNESBURG-POTCHEFSTROOM ROAD), THEN TURN RIGHT INTO R501, PROCEED PASS COROBRICK, DROP OFF, PROCEED TO EAST-DRIEFONTEIN ROAD, DROP OFF, PROCEED TO WEST-DRIEFONTEIN ROAD, DROP OFF, PROCEED TO FOUR WAY STOP, TURN INTO AGNEW STREET, PROCEED OVER RAILWAY LINE INTO AGATE STREET,PROCEED PASS ANNAN ROAD, THEN TURN INTO ONYX AVENUE, THEN TURN LEFT INTO CARLETONVILLE TAXI RANK, DROP OFF AND LOAD. AND BACK SAME ROUTE.
- 7.1.1.1 BEKKERSDAL MAIN TAXI RANK KHOMO-EA-HLABA (Origin), POORTJIE MAIN TAXI RANK (Destination) -GWRDMGWTS0539(1001H51001H000050377)FROM BEKKERSDAL KHOMO-EA-HLABA TAXI RANK, LOAD, TURN LEFT INTO KHOMO-EA-HLABA STREET, PROCEED AND TURN LEFT INTO R28, PROCEED PASS FOURWAY STOP (JHB-POTCH), PROCEED ON R28 AND ENTER POORTJIE MAIN TAXI RANK, DROP OFF AND LOAD AND BACK USING SAME ROUTE TO BEKKERSDAL VIA WESTONARIA
- 7.1.1.1 BEKKERSDAL MAIN TAXI RANK KHOMO-EA-HLABA (Origin), LIBANON MINE TAXI RANK (Destination) -GPWRDMGWTS0513(1001H51001GZ00050376)FROM BEKEKRSDAL MAIN RANK, LOAD, TURN LEFT INTO KHOMO-EA-HLABA STREET, PROCEED TO R28 ROAD,TURN LEFT INTO R28, TURN RIGHT INTO VANDERBIJL STREET, TURN LEFT AND PROCEED OVER THE RAIL-WAY CROSSING,THEN TURN RIGHT AND LEFT THEN PROCEED STRAIGHT AND TURN RIGHT INTO BRIDGES STREET, PROCEED STRAIGHT TO LIBANON MINE TAXI RANK, DROP OFF AND LOAD RETURN USING SAME ROUTE BACK TO BEKKERSDAL
- 7.1.1.1 WESTONARIA MAIN TAXI RANK (DAVIES STREET) (Origin), LIBANON MINE TAXI RANK (Destination) -GPWRDMGWTS0514(1000VO1001GZ00051614)FROM WESTONARIA DAVIES STREET TAXI RANK, LOAD, TURN LEFT INTO PRESIDENT STYN STREET, TURN RIGHT INTO BOTHA STREET WHICH JOINS BRIDGES STREET, THEN PROCEED STRAIGHT TO LIBANON MINE TAXI RANK. DROP OFF AND LOAD. AND RETURN THE SAME ROUTE
- 7.1.1.1 WESTONARIA MAIN TAXI RANK (DAVIES STREET) (Origin), VENTERSPOST AND TOWNSHIP PICK UP POINT NEXT TO POST OFFICE (Destination) - GPWRDMGWTS0520(1001GU1001H100050406)FROM WESTONARIA FORBES RANK, LOAD, TURN LEFT INTO FORBES STREET, THEN LEFT INTO CONDRINGTON STREET, THEN RIGHT OVER THE RAILWAY CROSSING, PROCEED AND TURN LEFT INTO VANDERBIJL STREET, PROCEED STRAIGHT TO VENTERPOST MINE, DROP OFF AND LOAD, THEN PROCEED TO VENTERPOST TOWNSHIP, DROP OFF AND LOAD. AND RETURN THE SAME ROUTE.
- 7.1.1.1 BEKKERSDAL MAIN TAXI RANK KHOMO-EA-HLABA (Origin), LEEUDOORN MINE TAXI RANK (Destination) -GPWRDMGWTS0511(1001H51001GY00051613)FROM BEKKERSDAL MAIN TAXI RANK, LOAD, TURN RIGHT INTO KHOMO-EA-HLABA STREET, PROCEED TO R28 ROAD, TURN LEFT INTO R28, THEN TURN RIGHT INTO N12,

LEADING TO POTCHEFSTROOM, THEN TURN LEFT INTO A PRIVATE ROAD, DROP OFF AND LOAD, PROCEED PASS GLENHARVIE, THEN TURN RIGHT INTO A PRIVATE ROAD LEADING TO LEEUDORN MINE TAXI RANK DROP OFF AND LOAD AND RETURN THE SAME ROUTE.

- 7.1.1.1 WESTONARIA MAIN TAXI RANK (DAVIES STREET) (Origin), RANDFONTEIN STATION MAIN TAXI RANK (Destination) - GPWRDMGWTS0526(1001GT1001G110050407)FROM FORBES STREET TAXI RANK, LOAD, PROCEED INTO FORBES STREET, PROCEED INTO BOTHA STREET, PROCEED UP TO EDWARDS STREET, TURN RIGHT INTO R28, PROCEED TO PEZVALLEY ROAD, DROP OFF, PROCEED TO SEGAETSHO ROAD DROP OFF, PROCEED TO NGQONYELA STREET, DROP OFF, PROCEED TO FOUR-WAY STOP, DROP OFF, PROCEED TO MAIN REEF ROAD IN RANDFONTEIN, TURN LEFT INTO TWEEDE STREET, TURN RIGHT INTO VILLAGE STREET, DROP OFF, PROCEED TO SUTHERLAND STREET, TURN LEFT INTO RANDFONTEIN STATION TAXI RANK, DROP OFF AND LOAD AND RETURN THE SAME ROUTE.
- 7.1.1.1 WESTONARIA MAIN TAXI RANK (DAVIES STREET) (Origin), ELISBURG MINE TAXI RANK (Destination) -GPWRDMGWTS0509(1000VO1001GW00050402)FROM WESTONARIA DAVIES STREET RANK, LOAD, PROCEED INTO PRESIDENT STREET, PROCEED INTO VAN RIEBEECK STREET, PROCEED INTO NEPTUNUS STREET, THEN TURN RIGHT INTO R28, PROCEED PASS FOUR WAY STOP, DROP OFF AND PICK UP ALONG R28, PROCEED INTO R28 ROAD LEADING TO VEREENIGING, THEN TURN RIGHT INTO A PRIVATE ROAD PASSING HILLSHAVEN, DROP OFF AND PICK UP, THEN PROCEED INTO D1520 ROAD, TURN LEFT INTO A PRIVATE ROAD LEADING TO ELISBURG MINE TAXI RANK. DROP OFF AND LOAD AND RETURN THE SAME ROUTE.
- 7.1.1.1 WESTONARIA MAIN TAXI RANK (DAVIES STREET) (Origin), KLOOF MINE TAXI RANK (Destination) -GPWRDMGWTS0510(1000VO1001GX00050404)FROM WESTONARIA DAVIES STREET TAXI RANK, LOAD, TURN LEFT INTO PRESIDENT STYN STREET, TURN RIGHT INTO VAN RIEBEECK STREET, TURN RIGHT INTO JAN BLIGNAUT STREET, THEN TURN RIGHT INTO N12 LEADING TO POTCHEFSTROOM, THEN TURN LEFT INTO A PRIVATE ROAD, DROP OFF AND PICK UP, TURN LEFT INTO BURNSKLOOF DRIVE, DROP OFF NEXT TO TOTAL GARAGE, PROCEED AND TURN LEFT INTO WATERKLOOF STREET, PROCEED PASS FOURWAY STOP, TURN RIGHT INTO BLOMSKLOOF DRIVE, PROCEED AND DROP OFF AND PICK UP AT SPAR, PROCEED AND TURN RIGHT INTO BULIERSKLOOF STREET, DROP OFF, PROCEED AND TURN LEFT INTO PROTEA AVENUE, DROP OFF, TURN BACK AT PINE STREET AND RETURN ALONG PROTEA AVENUE, TURN LEFT INTO GLENHARVIE ROAD, PROCEED PASS KLOOF MINE MAIN OFFICES, PROCEED AND TURN LEFT INTO THE KLOOF OLD POST OFFICES, PROCEED AND TURN RIGHT INTO THE MINE MAIN GATE, PROCEED INTO THE MINE TAXI RANK, DROP OFF AND LOAD.RETURN THE SAME ROUTE
- 7.1.1.1 WESTONARIA MAIN TAXI RANK (EDWARD STREET) (Origin), COOKE 3 MINE TAXI RANK (Destination) -GPWRDMGWTS0527(1001GU1001HB10050405)FROM WESTONARIA EDWARD STREET MAIN TAXI RANK, LOAD, TURN RIGHT FORBES STREET, PROCEED AND TURN LEFT INTO VAN REEBIEK STREET, TURN LEFT INTO NEPTUNUS STREET, TURN RIGHT INTO R28, TURN LEFT INTO N12, PROCEED PASS SIMUNYE EXT 4, TURN LEFT INTO COOK SECTION PRIVATE RD, PROCEED ACROSS RAILWAY LINE, PROCEED AND ENTER COOK 3 MINE TAXI RANK, DROP OFF AND LOAD. RETURN THE SAME ROUTE
- 7.1.1.2 BEKKERSDAL MAIN TAXI RANK KHOMO-EA-HLABA (Origin), WESTERN AREAS MINE MAIN TAXI RANK (Destination) - GPWRDMGWTS0538(1000VO1001GV00050401)FROM BEKKERSDAL MAIN TAXI RANK, LOAD, TURN LEFT INTO KHOMO-EA-HLABA STREET, TURN LEFT INTO R28, PROCEED PAST SIMUNYE SETTLEMENT, TURN LEFT INTO N12, THEN TURN RIGHT INTO PRIVATE ROAD LEADING TO WESTERN AREAS MINE TAXI RANK, DROP OFF AND LOAD. AND RETURN THE SAME ROUTE
- 7.1.1.2 WESTONARIA MAIN TAXI RANK (DAVIES STREET) (Origin), LENASIA & BARA STATION MAIN TAXI RANK (TRADE ROUTE MALL) (Destination) GPWRDMGWTS0522(1000VO1001H300050403)FROM WESTONARIA DAVIES STREET RANK, LOAD, PROCEED INTO PRESIDENT STREET, PROCEED INTO VAN RIEBEECK STREET, PROCEED INTO NEPUTUNUS STREET, TURN RIGHT INTO R28, THEN LEFT INTO N12, PROCEED TO ZUURBEKOM GARAGE, DROP OFF AND LOAD, PROCEED INTO R558, LEADING TO LENASIA, PROCEED OVER THE RAILWAY CROSSING, PROCEED TO TRADE ROUTE MALL MAIN RANK, DROP OFF BACK, RETURN BACK TO N12 LEADING TO JOHANNESBURG, THEN TURN LEFT INTO OLD POTCHEFSTROOM ROAD, PROCEED TO PROTEA GARDEN MALL, DROP OFF, PROCEED TO MOROKA POLICE STATION, DROP OFF ALONG THE ROAD, PROCEED TO PIMVILLE, DROP OFF ALONG THE ROAD , PROCEED TO BARAGWANATH TAXI RANK, DROP OFF AND LOAD. AND RETURN THE SAME ROUTE
- 7.1.1.2 WESTONARIA MAIN TAXI RANK (DAVIES STREET) (Origin), LEEUDOORN MINE TAXI RANK (Destination) -GPWRDMGWTS0512(1000VO1001GY00050399)FROM WESTONARIA DAVIES STREET MAIN RANK, LOAD, TURN LEFT INTO PRESIDENT STEIN STREET, PROCEED AND TURN RIGHT INTO VAN BIEBEEK STREET, TURN RIGHT INTO JAN BLIGNAUT ROAD, PROCEED AND JOIN N12 LEADING TO POTCEFSTROOM, THEN TURN LEFT INTO A 17

PRIVATE ROAD, DROP OFF AND LOAD, PROCEED PASS GLENHARVIE, THEN TURN RIGHT INTO A PRIVATE ROAD LEADING TO LEEUDORN MINE TAXI RANK, DROP OFF AND LOAD AND RETURN THE SAME ROUTE

- 7.1.1.2 BEKKERSDAL MAIN TAXI RANK KHOMO-EA-HLABA (Origin), RANDFONTEIN STATION MAIN TAXI RANK (Destination) - GPWRDMGWTS0525(1000141001G110050398)FROM KHOMO-EA-HLABA STREET, LOAD, TURN RIGHT INTO R28 TO RANDFONTEIN, PROCEED TO PELZVALLEY ROAD, DROP OFF AND PICK UP ALONG THE ROAD, PROCEED TO SEGAETSHO ROAD, DROP OFF AND PICK UP, PROCEED TO NGQONYELA STREET, DROP OFF AND PICK UP, PROCEED TO FOUR WAY STOP, DROP OFF, PROCEED TO RANDFONTEIN MAIN REEF ROAD, TURN LEFT INTO TWEEDE STREET, AND TURN RIGHT INTO VILLAGE STREET, DROP OFF, PROCEED TO SUTHERLAND STREET, TURN LEFT AND ENTER RANDFONTEIN STATION MAIN TAXI RANK, DROP OFF AND LOAD AND RETURN SAME ROUTE.
- 7.1.1.2 WESTONARIA MAIN TAXI RANK (DAVIES STREET) (Origin), POORTJIE MAIN TAXI RANK (Destination) -GPWRDMGWTS0515(1000VO1001H000050400)FROM WESTONARIA DAVIES STREET RANK, LOAD, PROCEED INTO PRESIDENT STREET, PROCEED INTO NEPTUNUS STREET, THEN TURN RIGHT INTO R28, PROCEED PASS FOUR WAY STOP, ALONG R28 DROP OFF, PROCEED TO ENGEN GARAGE DROP OFF AND PICK UP, PROCEED TO JACHFONTEIN, DROP OFF AND PICK UP, PROCEED AND TURN LEFT INTO A ROAD LEADING TO POORTJIE MAIN RANK, DROP OFF AND LOAD AND RETURN THE SAME ROUTE
- 7.1.1.2 WESTONARIA MAIN TAXI RANK (FORGES STREET) (Origin), RANDFONTEIN STATION MAIN TAXI RANK (Destination) - GPWRDMGWTS0501(1001GT1001G110050397)FROM WESTONARIA FORBES STREET MAIN TAXI RANK, LOAD, PROCEED INTO FORBES STREET, PROCEED INTO BOTHA STREET, PROCEED TO EDWARD STREET, PROCEED INTO R28, DROP-OFF AND LOAD NEXT TO SEGAETSHO ROAD, PROCEED TO NGQONYELA STREET, DROP -OFF AND PICK UP, PROCEED TO FOUR WAYS STOP, DROP OFF, PROCEED TO RANDFONTEIN MAIN REEF ROAD AND THEN TURN LEFT INTO TWEEDE STREET, TURN RIGHT INTO VILLAGE STREET, DROP OFF, PROCEED TO SUTHERLAND STREET, TURN RIGHT INTO RANDFONTEIN STATION MAIN TAXI RANK, DROP OFF AND LOAD. RETURN THE SAME ROUTE
- 7.1.1.2 BEKKERSDAL MAIN TAXI RANK KHOMO-EA-HLABA (Origin), CARLETONVILLE MAIN TAXI RANK (Destination) -GPWRDMGWTS0529(10001410000M10050393)FROM BEKKERSDAL TAXI RANK ON KHOMO-EA-HLABA STREET, LOAD, TURN LEFT INTO R28, PROCEED PAST SIMUNYE SETTLEMENT UNTIL FOURWAY STOP (JOHANNESBURG-POTCHEFSTROOM). TURN RIGHT INTO N12 WEST, PROCEED AND TURN RIGHT INTO R501, PROCEED TO COROBRICK, DROP OFF, PROCEED TO EAST-DRIEFONTEIN ROAD, DROP OFF, PROCEED TO WEST-DRIEFONTEIN ROAD, DROP OFF, PROCEED TO FOURWAY STOP, TURN RIGHT INTO AGNEW ROAD, PROCEED OVER RAILWAY LINE INTO AGATE STREET, PROCEED PASS ANNAN ROAD, THEN TURN INTO ONXY AVENUE, AND THEN TURN LEFT INTO CARLETONVILLE TAXI RANK, DROP OFF AND LOAD AND BACK THE SAME ROUTE
- 7.1.1.2 BEKKERSDAL MAIN TAXI RANK KHOMO-EA-HLABA (Origin), MACHAENENG TAXI RANK (Destination) -GPWRDMGWTS0547(1000141001H800050395)FROM BEKKERSDAL TAXI RANK, LOAD, TURN LEFT INTO KHOMO-EA-HLABA STREET, PROCEED AND TURN LEFT INTO R28 TO VEREENIGING, PROCEED AND PASS THE JHB-POTCH FOUR-WAY STOP. PROCEED ON R28 AND TURN LEFT INTO GOLDEN HIGHWAY, AND TURN RIGHT INTO EVATON. COLLECT HAWKERS FROM THE FOLLOWING ADDRESS – 293 AVENDAL RD, 276 BATES ROAD, 293 WEST ROAD, 380 AVONDAL ROAD, 277 AVONDAL RD BACK THE SAME ROUTE
- 7.1.1.2 BEKKERSDAL MAIN TAXI RANK KHOMO-EA-HLABA (Origin), JOHANNESBURG WANDERES MAIN RANK (Destination) - GPWRDMGWTS0524(1000141001H600050394)FROM BEKKERSDAL TAXI RANK, LOAD, PROCEED INTO KHOMO-EA-HLABA STREET, PROCEED PASS BEKKERSDAL WEST CLINIC UNTIL STOP SIGN, TURN RIGHT INTO R28. AT THE FOUR-WAY STOP, TURN LEFT INTO N12, PROCEED PASS ZUURBEKOM GARAGE, DROP OFF AND PICK UP, PROCEED TO LENZ N12 ROBOT, DROP OFF ALONG THE ROAD, PROCEED PASS THE SOWETO TURN-OFF, PROCEED ON N12, TURN LEFT INTO M2 EAST AND THEN TURN INTO RISSIK STREET. TURN RIGHT INTO BREE STREET AND THEN TURN LEFT INTO WANDERERS STREET, PROCEED AND ENTER WANDERES TAXI RANK. DROP OFF AND LOAD AND BACK THE SAME ROUTE.
- 7.1.1.2 BEKKERSDAL MAIN TAXI RANK KHOMO-EA-HLABA (Origin), WESTONARIA MAIN TAXI RANK (EDWARD STREET) (Destination) - GPWRDMGWTS0505(1000141001GU00050392)FROM BEKKERSDAL MAIN TAXI RANK, LOAD, TURN RIGHT INTO KHOMO-EA-HLABA STREET, PROCEED AND TURN LEFT INTO R28, PROCEED AND TURN RIGHT INTO VAN DER BEIJL STREET. DROP OFF AND PICK UP, PROCEED TO GRINAKER, DROP OFF AND PICK UP, THEN TURN LEFT TO RAILWAY CROSSING, THEN TURN RIGHT INTO INDUSTRIAL AREA INTO DARFCALL STREET, PROCEED AND TURN LEFT INTO EDWARD AVENUE, PROCEED AND TURN RIGHT INTO THE WESTONARIA EDWARD STREET TAXI RANK. DROP OFF AND LOAD.

RETURN THE SAM EROUTE

ALTERNATIVELY: FROM R28, DROP OFF AT REAKAGA ROAD, PROCEED AND TURN BACK INTO EDWARD STREET, PROCEED ON EDWARD AND DROP OFF ALONG THE ROAD, PROCEED UNTIL YOU EBTER THE WESTONARION EDWARD STREET TAXI RANK

RETURN: TURN RIGHT INTO FORBES STREET, TURN LEFT INTO BOTHA STREET, TURN RIGHT INTO EDWARD STREET, AND PROCEED THROUGH THE SAME ROUTE TO BEKKERSDAL MAIN TAXI RANK.

- 7.1.1.3 BEKKERSDAL MAIN TAXI RANK KHOMO-EA-HLABA (Origin), COOKE 1, 2,3 & DOORNKOP MINE TAXI RANK (Destination) - GPWRDMGWTS0530(1000141001HA10050389)FROM BEKKERSDAL MAIN RANK, LOAD, TURN LEFT INTO KHOMO-EA-HLABA STREET, TURN LEFT INTO PANYA-PANYA STREET, THEN PROCEED TOWARDS THE NORTH-WEST, EXIT INTO THE ROAD BETWEEN R28 & R559, THEN TURN RIGHT INTO COOKE 2 MINE RANK, DROP OFF AND LOAD, PROCEED TO COOKE 3 MINE RANK, DROP OFF AND LOAD,PROCEED TO COOKE 1 MINE RANK, DROP OFF AND LOAD,RETURN BACK TO R559, PROCEED AND TURN LEFT INTO R558, PROCEED AND RETURN THE SAME ROUTE TO BEKKERSDAL
- 7.1.1.3 BEKKERSDAL MAIN TAXI RANK KHOMO-EA-HLABA (Origin), WESTERN AREAS MINE MAIN TAXI RANK (Destination) - GPWRDMGWTS0517(1000141001GV00050391)FROM BEKKERSDAL MAIN RANK KHOMO-EA-HLABA STREET, LOAD, TURN LEFT INTO R28 PROCEED, PROCEED PAST SIMUNYE SETTLEMENT, PROCEED TO FOUR WAY STOP, DROP OFF AND LOAD THEN TURN LEFT INTO N12, THEN TURN RIGHT INTO A PRIVATE ROAD LEADING STRAIGHT TO WESTERN AREAS MINE TAXI RANK, DROP OFF AND LOAD AND RETURN THE SAME ROUTE
- 7.1.1.3 BEKKERSDAL MAIN TAXI RANK KHOMO-EA-HLABA (Origin), LENASIA & BARA MAIN TAXI RANK (STATRADE ROUTE MALL) (Destination) - GPWRDMGWTS0521(1000141001H200050390)FROM BEKKERSDAL MAIN RANK, RIGHT INTO KHOMO-EA-HLABA STREET, LOAD, THEN TURN LEFT INTO R28, THEN TURN LEFT INTO N12 LEADING TO JOHANNESBURG, THEN TURN RIGHT INTO R558 LEADING TO LENASIA, THEN TURN LEFT AND PROCEED OVER THE RAILWAY CROSSING, PROCEED TO MAIN RANK TRADE ROUTE MALL, DROP OFF, THEN BACK TO N12 LEADING TO JOHANNESBURG, THEN TURN LEFT INTO OLD POTCHEFSTROOM ROAD, STRAIGHT, PASS PROTEA GARDENS MALL, DROP OFF, PROCEED TO MOROKA POLICE STATION, DROP OFF ALONG THE ROAD, PROCEED TO PIMVILLE, DROP OFF, PROCEED TO BARAGWANATH TAXI RANK, DROP OFF AND LOAD AND RETURN THE SAME ROUTE.
- 7.1.1.3 BEKKERSDAL MAIN TAXI RANK KHOMO-EA-HLABA (Origin), VENTERSPOST AND TOWNSHIP PICK UP POINT NEXT TO POST OFFICE (Destination) - GPWRDMGWTS0532(1000141001H100050387)FROM BEKKERSDAL MAIN RANK, LOAD, TURN LEFT INTO KHOMO-EA-HLABA STREET, PROCEED STRAIGHT AND PASS THE R28, TURN RIGHT INTO A ROAD LEADING TO VENTERSPOST, PROCEED AND DROP OFF AT STOP SIGN, TURN RIGHT INTO VENTERSPOST PRIVATE ROAD, PROCEED AND ENTER VENTERSPOST TOWNSHIP TEMPORARY TAXI RANK NEXT TO POST OFFICE, DROP OFF AND LOAD. RETURN BACK THE SAME ROUTE
- 7.1.1.3 BEKKERSDAL MAIN TAXI RANK KHOMO-EA-HLABA (Origin), LERATON HOSPITAL TAXI RANK (Destination) -GPWRDMGWTS0531(1000141001H910050388)FROM BEKKERSDAL MAIN RANK, LOAD, TURN LEFT INTO KHOMO-EA-HLABA STREET, TURN LEFT INTO PANYA-PANYA STREET, PROCEED TO THE NORTH WEST EXIT, TURN RIGHT INTO THE ROAD BETWEEN R28 & R558, THEN STRAIGHT AND TURN LEFT INTO R559. THEN STRAIGHT AND PASS A FOURWAY STOP, AND LEFT INTO LERATONG HOSPITAL MAIN TAXI RANK, DROP OFF AND LOAD. AND RETURN SAME ROUTE

 1) AOGPGP0110275 2) MF MAIEANE 6411220883089 7	3) 3134 MODISAOTSILE STREET, BEKKESDAL, WESTONARIA, 1779 GREATER WESTONARIA TRANSPORT SERVICES
4) not available New OL 6)	5) 1 x 14 (Seating) Gazette Number: WR30 (18 Apr 2012)

7.1.) Proposed List of Routes

7.1.1.) Minibus taxi-type service

7.1.1.1. BEKKERSDAL MAIN TAXI RANK KHOMO-EA-HLABA (Origin), LERATON HOSPITAL TAXI RANK (Destination) -GPWRDMGWTS0531(1000141001H910050388)FROM BEKKERSDAL MAIN RANK, LOAD, TURN LEFT INTO KHOMO-EA-HLABA STREET, TURN LEFT INTO PANYA-PANYA STREET, PROCEED TO THE NORTH WEST EXIT, TURN RIGHT INTO THE ROAD BETWEEN R28 & R558, THEN STRAIGHT AND TURN LEFT INTO R559. THEN STRAIGHT AND PASS A FOURWAY STOP, AND LEFT INTO LERATONG HOSPITAL MAIN TAXI RANK, DROP OFF AND LOAD.

AND RETURN SAME ROUTE

- 7.1.1.2. BEKKERSDAL MAIN TAXI RANK KHOMO-EA-HLABA (Origin), VENTERSPOST AND TOWNSHIP PICK UP POINT NEXT TO POST OFFICE (Destination) - GPWRDMGWTS0532(1000141001H100050387)FROM BEKKERSDAL MAIN RANK, LOAD, TURN LEFT INTO KHOMO-EA-HLABA STREET, PROCEED STRAIGHT AND PASS THE R28, TURN RIGHT INTO A ROAD LEADING TO VENTERSPOST, PROCEED AND DROP OFF AT STOP SIGN, TURN RIGHT INTO VENTERSPOST PRIVATE ROAD, PROCEED AND ENTER VENTERSPOST TOWNSHIP TEMPORARY TAXI RANK NEXT TO POST OFFICE, DROP OFF AND LOAD. RETURN BACK THE SAME ROUTE
- 7.1.1.3. BEKKERSDAL MAIN TAXI RANK KHOMO-EA-HLABA (Origin), LENASIA & BARA MAIN TAXI RANK (STATRADE ROUTE MALL) (Destination) - GPWRDMGWTS0521(1000141001H200050390)FROM BEKKERSDAL MAIN RANK, RIGHT INTO KHOMO-EA-HLABA STREET, LOAD, THEN TURN LEFT INTO R28, THEN TURN LEFT INTO N12 LEADING TO JOHANNESBURG, THEN TURN RIGHT INTO R558 LEADING TO LENASIA, THEN TURN LEFT AND PROCEED OVER THE RAILWAY CROSSING, PROCEED TO MAIN RANK TRADE ROUTE MALL, DROP OFF, THEN BACK TO N12 LEADING TO JOHANNESBURG, THEN TURN LEFT INTO OLD POTCHEFSTROOM ROAD, STRAIGHT, PASS PROTEA GARDENS MALL, DROP OFF, PROCEED TO MOROKA POLICE STATION, DROP OFF ALONG THE ROAD, PROCEED TO PIMVILLE, DROP OFF, PROCEED TO BARAGWANATH TAXI RANK, DROP OFF AND LOAD AND RETURN THE SAME ROUTE.
- 7.1.1.4. BEKKERSDAL MAIN TAXI RANK KHOMO-EA-HLABA (Origin), WESTERN AREAS MINE MAIN TAXI RANK (Destination) - GPWRDMGWTS0517(1000141001GV00050391)FROM BEKKERSDAL MAIN RANK KHOMO-EA-HLABA STREET, LOAD,TURN LEFT INTO R28 PROCEED, PROCEED PAST SIMUNYE SETTLEMENT, PROCEED TO FOUR WAY STOP, DROP OFF AND LOAD THEN TURN LEFT INTO N12, THEN TURN RIGHT INTO A PRIVATE ROAD LEADING STRAIGHT TO WESTERN AREAS MINE TAXI RANK, DROP OFF AND LOAD AND RETURN THE SAME ROUTE
- 7.1.1.5. BEKKERSDAL MAIN TAXI RANK KHOMO-EA-HLABA (Origin), COOKE 1, 2,3 & DOORNKOP MINE TAXI RANK (Destination) - GPWRDMGWTS0530(1000141001HA10050389)FROM BEKKERSDAL MAIN RANK, LOAD, TURN LEFT INTO KHOMO-EA-HLABA STREET, TURN LEFT INTO PANYA-PANYA STREET, THEN PROCEED TOWARDS THE NORTH-WEST, EXIT INTO THE ROAD BETWEEN R28 & R559, THEN TURN RIGHT INTO COOKE 2 MINE RANK, DROP OFF AND LOAD, PROCEED TO COOKE 3 MINE RANK, DROP OFF AND LOAD,PROCEED TO COOKE 1 MINE RANK, DROP OFF AND LOAD,RETURN BACK TO R559, PROCEED AND TURN LEFT INTO R558, PROCEED AND RETURN THE SAME ROUTE TO BEKKERSDAL
- 7.1.1.6. BEKKERSDAL MAIN TAXI RANK KHOMO-EA-HLABA (Origin), WESTONARIA MAIN TAXI RANK (EDWARD STREET) (Destination) - GPWRDMGWTS0505(1000141001GU00050392)FROM BEKKERSDAL MAIN TAXI RANK, LOAD, TURN RIGHT INTO KHOMO-EA-HLABA STREET, PROCEED AND TURN LEFT INTO R28, PROCEED AND TURN RIGHT INTO VAN DER BEIJL STREET. DROP OFF AND PICK UP, PROCEED TO GRINAKER, DROP OFF AND PICK UP, THEN TURN LEFT TO RAILWAY CROSSING, THEN TURN RIGHT INTO INDUSTRIAL AREA INTO DARFCALL STREET, PROCEED AND TURN LEFT INTO EDWARD AVENUE, PROCEED AND TURN RIGHT INTO THE WESTONARIA EDWARD STREET TAXI RANK. DROP OFF AND LOAD.

RETURN THE SAM EROUTE

ALTERNATIVELY: FROM R28, DROP OFF AT REAKAGA ROAD, PROCEED AND TURN BACK INTO EDWARD STREET, PROCEED ON EDWARD AND DROP OFF ALONG THE ROAD, PROCEED UNTIL YOU EBTER THE WESTONARION EDWARD STREET TAXI RANK

RETURN: TURN RIGHT INTO FORBES STREET, TURN LEFT INTO BOTHA STREET, TURN RIGHT INTO EDWARD STREET, AND PROCEED THROUGH THE SAME ROUTE TO BEKKERSDAL MAIN TAXI RANK.

- 7.1.1.7. BEKKERSDAL MAIN TAXI RANK KHOMO-EA-HLABA (Origin), CARLETONVILLE MAIN TAXI RANK (Destination) -GPWRDMGWTS0529(10001410000M10050393)FROM BEKKERSDAL TAXI RANK ON KHOMO-EA-HLABA STREET, LOAD, TURN LEFT INTO R28, PROCEED PAST SIMUNYE SETTLEMENT UNTIL FOURWAY STOP (JOHANNESBURG-POTCHEFSTROOM). TURN RIGHT INTO N12 WEST, PROCEED AND TURN RIGHT INTO R501, PROCEED TO COROBRICK, DROP OFF, PROCEED TO EAST-DRIEFONTEIN ROAD, DROP OFF, PROCEED TO WEST-DRIEFONTEIN ROAD, DROP OFF, PROCEED TO FOURWAY STOP, TURN RIGHT INTO AGNEW ROAD, PROCEED OVER RAILWAY LINE INTO AGATE STREET, PROCEED PASS ANNAN ROAD, THEN TURN INTO ONXY AVENUE, AND THEN TURN LEFT INTO CARLETONVILLE TAXI RANK, DROP OFF AND LOAD AND BACK THE SAME ROUTE
- 7.1.1.8. BEKKERSDAL MAIN TAXI RANK KHOMO-EA-HLABA (Origin), JOHANNESBURG WANDERES MAIN RANK (Destination) - GPWRDMGWTS0524(1000141001H600050394)FROM BEKKERSDAL TAXI RANK, LOAD, PROCEED INTO KHOMO-EA-HLABA STREET, PROCEED PASS BEKKERSDAL WEST CLINIC UNTIL STOP SIGN, TURN RIGHT

INTO R28. AT THE FOUR-WAY STOP, TURN LEFT INTO N12, PROCEED PASS ZUURBEKOM GARAGE, DROP OFF AND PICK UP, PROCEED TO LENZ N12 ROBOT, DROP OFF ALONG THE ROAD, PROCEED PASS THE SOWETO TURN-OFF, PROCEED ON N12, TURN LEFT INTO M2 EAST AND THEN TURN INTO RISSIK STREET. TURN RIGHT INTO BREE STREET AND THEN TURN LEFT INTO WANDERERS STREET, PROCEED AND ENTER WANDERES TAXI RANK. DROP OFF AND LOAD AND BACK THE SAME ROUTE.

- 7.1.1.9. BEKKERSDAL MAIN TAXI RANK KHOMO-EA-HLABA (Origin), MACHAENENG TAXI RANK (Destination) -GPWRDMGWTS0547(1000141001H800050395)FROM BEKKERSDAL TAXI RANK, LOAD, TURN LEFT INTO KHOMO-EA-HLABA STREET, PROCEED AND TURN LEFT INTO R28 TO VEREENIGING, PROCEED AND PASS THE JHB-POTCH FOUR-WAY STOP. PROCEED ON R28 AND TURN LEFT INTO GOLDEN HIGHWAY, AND TURN RIGHT INTO EVATON. COLLECT HAWKERS FROM THE FOLLOWING ADDRESS – 293 AVENDAL RD, 276 BATES ROAD, 293 WEST ROAD, 380 AVONDAL ROAD, 277 AVONDAL RD BACK THE SAME ROUTE
- 7.1.1.1 WESTONARIA MAIN TAXI RANK (FORGES STREET) (Origin), RANDFONTEIN STATION MAIN TAXI RANK (Destination) - GPWRDMGWTS0501(1001GT1001G110050397)FROM WESTONARIA FORBES STREET MAIN TAXI RANK, LOAD, PROCEED INTO FORBES STREET, PROCEED INTO BOTHA STREET, PROCEED TO EDWARD STREET, PROCEED INTO R28, DROP-OFF AND LOAD NEXT TO SEGAETSHO ROAD, PROCEED TO NGQONYELA STREET, DROP -OFF AND PICK UP, PROCEED TO FOUR WAYS STOP, DROP OFF, PROCEED TO RANDFONTEIN MAIN REEF ROAD AND THEN TURN LEFT INTO TWEEDE STREET, TURN RIGHT INTO VILLAGE STREET, DROP OFF, PROCEED TO SUTHERLAND STREET, TURN RIGHT INTO RANDFONTEIN STATION MAIN TAXI RANK, DROP OFF AND LOAD. RETURN THE SAME ROUTE
- 7.1.1.1 BEKKERSDAL MAIN TAXI RANK KHOMO-EA-HLABA (Origin), RANDFONTEIN STATION MAIN TAXI RANK (Destination) - GPWRDMGWTS0525(1000141001G110050398)FROM KHOMO-EA-HLABA STREET, LOAD, TURN RIGHT INTO R28 TO RANDFONTEIN, PROCEED TO PELZVALLEY ROAD, DROP OFF AND PICK UP ALONG THE ROAD, PROCEED TO SEGAETSHO ROAD, DROP OFF AND PICK UP, PROCEED TO NGQONYELA STREET, DROP OFF AND PICK UP, PROCEED TO FOUR WAY STOP, DROP OFF, PROCEED TO RANDFONTEIN MAIN REEF ROAD, TURN LEFT INTO TWEEDE STREET, AND TURN RIGHT INTO VILLAGE STREET, DROP OFF, PROCEED TO SUTHERLAND STREET, TURN LEFT AND ENTER RANDFONTEIN STATION MAIN TAXI RANK, DROP OFF AND LOAD AND RETURN SAME ROUTE.
- 7.1.1.1 WESTONARIA MAIN TAXI RANK (DAVIES STREET) (Origin), LEEUDOORN MINE TAXI RANK (Destination) -GPWRDMGWTS0512(1000VO1001GY00050399)FROM WESTONARIA DAVIES STREET MAIN RANK, LOAD, TURN LEFT INTO PRESIDENT STEIN STREET, PROCEED AND TURN RIGHT INTO VAN BIEBEEK STREET, TURN RIGHT INTO JAN BLIGNAUT ROAD, PROCEED AND JOIN N12 LEADING TO POTCEFSTROOM, THEN TURN LEFT INTO A PRIVATE ROAD, DROP OFF AND LOAD, PROCEED PASS GLENHARVIE, THEN TURN RIGHT INTO A PRIVATE ROAD LEADING TO LEEUDORN MINE TAXI RANK, DROP OFF AND LOAD AND RETURN THE SAME ROUTE
- 7.1.1.1 WESTONARIA MAIN TAXI RANK (DAVIES STREET) (Origin), POORTJIE MAIN TAXI RANK (Destination) -GPWRDMGWTS0515(1000VO1001H000050400)FROM WESTONARIA DAVIES STREET RANK, LOAD, PROCEED INTO PRESIDENT STREET, PROCEED INTO NEPTUNUS STREET, THEN TURN RIGHT INTO R28, PROCEED PASS FOUR WAY STOP, ALONG R28 DROP OFF, PROCEED TO ENGEN GARAGE DROP OFF AND PICK UP, PROCEED TO JACHFONTEIN, DROP OFF AND PICK UP, PROCEED AND TURN LEFT INTO A ROAD LEADING TO POORTJIE MAIN RANK, DROP OFF AND LOAD AND RETURN THE SAME ROUTE
- 7.1.1.1 WESTONARIA MAIN TAXI RANK (DAVIES STREET) (Origin), LENASIA & BARA STATION MAIN TAXI RANK (TRADE ROUTE MALL) (Destination) GPWRDMGWTS0522(1000VO1001H300050403)FROM WESTONARIA DAVIES STREET RANK, LOAD, PROCEED INTO PRESIDENT STREET, PROCEED INTO VAN RIEBEECK STREET, PROCEED INTO NEPUTUNUS STREET, TURN RIGHT INTO R28, THEN LEFT INTO N12, PROCEED TO ZUURBEKOM GARAGE, DROP OFF AND LOAD, PROCEED INTO R558, LEADING TO LENASIA, PROCEED OVER THE RAILWAY CROSSING, PROCEED TO TRADE ROUTE MALL MAIN RANK, DROP OFF BACK, RETURN BACK TO N12 LEADING TO JOHANNESBURG, THEN TURN LEFT INTO OLD POTCHEFSTROOM ROAD, PROCEED TO PROTEA GARDEN MALL, DROP OFF, PROCEED TO MOROKA POLICE STATION, DROP OFF ALONG THE ROAD, PROCEED TO PIMVILLE, DROP OFF ALONG THE ROAD , PROCEED TO BARAGWANATH TAXI RANK, DROP OFF AND LOAD.

AND RETURN THE SAME ROUTE

7.1.1.1 BEKKERSDAL MAIN TAXI RANK KHOMO-EA-HLABA (Origin), WESTERN AREAS MINE MAIN TAXI RANK (Destination) - GPWRDMGWTS0538(1000VO1001GV00050401)FROM BEKKERSDAL MAIN TAXI RANK, LOAD, TURN LEFT INTO KHOMO-EA-HLABA STREET, TURN LEFT INTO R28, PROCEED PAST SIMUNYE SETTLEMENT, TURN LEFT INTO N12, THEN TURN RIGHT INTO PRIVATE ROAD LEADING TO WESTERN AREAS MINE TAXI RANK, DROP OFF AND LOAD. AND RETURN THE SAME ROUTE

21

- 7.1.1.1 WESTONARIA MAIN TAXI RANK (DAVIES STREET) (Origin), ELISBURG MINE TAXI RANK (Destination) -GPWRDMGWTS0509(1000VO1001GW00050402)FROM WESTONARIA DAVIES STREET RANK, LOAD, PROCEED INTO PRESIDENT STREET, PROCEED INTO VAN RIEBEECK STREET, PROCEED INTO NEPTUNUS STREET, THEN TURN RIGHT INTO R28, PROCEED PASS FOUR WAY STOP, DROP OFF AND PICK UP ALONG R28, PROCEED INTO R28 ROAD LEADING TO VEREENIGING, THEN TURN RIGHT INTO A PRIVATE ROAD PASSING HILLSHAVEN, DROP OFF AND PICK UP, THEN PROCEED INTO D1520 ROAD, TURN LEFT INTO A PRIVATE ROAD LEADING TO ELISBURG MINE TAXI RANK. DROP OFF AND LOAD AND RETURN THE SAME ROUTE.
- 7.1.1.1 WESTONARIA MAIN TAXI RANK (EDWARD STREET) (Origin), COOKE 3 MINE TAXI RANK (Destination) -GPWRDMGWTS0527(1001GU1001HB10050405)FROM WESTONARIA EDWARD STREET MAIN TAXI RANK, LOAD, TURN RIGHT FORBES STREET, PROCEED AND TURN LEFT INTO VAN REEBIEK STREET, TURN LEFT INTO NEPTUNUS STREET, TURN RIGHT INTO R28, TURN LEFT INTO N12, PROCEED PASS SIMUNYE EXT 4, TURN LEFT INTO COOK SECTION PRIVATE RD, PROCEED ACROSS RAILWAY LINE, PROCEED AND ENTER COOK 3 MINE TAXI RANK, DROP OFF AND LOAD. RETURN THE SAME ROUTE
- 7.1.1.1 WESTONARIA MAIN TAXI RANK (DAVIES STREET) (Origin), KLOOF MINE TAXI RANK (Destination) -GPWRDMGWTS0510(1000VO1001GX00050404)FROM WESTONARIA DAVIES STREET TAXI RANK, LOAD, TURN LEFT INTO PRESIDENT STYN STREET, TURN RIGHT INTO VAN RIEBEECK STREET, TURN RIGHT INTO JAN BLIGNAUT STREET, THEN TURN RIGHT INTO N12 LEADING TO POTCHEFSTROOM, THEN TURN LEFT INTO A PRIVATE ROAD, DROP OFF AND PICK UP, TURN LEFT INTO BURNSKLOOF DRIVE, DROP OFF NEXT TO TOTAL GARAGE, PROCEED AND TURN LEFT INTO WATERKLOOF STREET, PROCEED PASS FOURWAY STOP, TURN RIGHT INTO BLOMSKLOOF DRIVE, PROCEED AND DROP OFF, AND PICK UP AT SPAR, PROCEED AND TURN RIGHT INTO BUNSKLOOF STREET, DROP OFF, PROCEED AND TURN LEFT INTO PROTEA AVENUE, DROP OFF, TURN BACK AT PINE STREET AND RETURN ALONG PROTEA AVENUE, TURN LEFT INTO GLENHARVIE ROAD, PROCEED PASS KLOOF MINE MAIN OFFICES, PROCEED AND TURN LEFT NEXT TO THE KLOOF OLD POST OFFICES, PROCEED AND TURN RIGHT INTO THE MINE MAIN GATE, PROCEED INTO THE MINE TAXI RANK, DROP OFF AND LOAD.RETURN THE SAME ROUTE
- 7.1.1.1 WESTONARIA MAIN TAXI RANK (DAVIES STREET) (Origin), RANDFONTEIN STATION MAIN TAXI RANK (Destination) - GPWRDMGWTS0526(1001GT1001G110050407)FROM FORBES STREET TAXI RANK, LOAD, PROCEED INTO FORBES STREET, PROCEED INTO BOTHA STREET, PROCEED UP TO EDWARDS STREET, TURN RIGHT INTO R28, PROCEED TO PEZVALLEY ROAD, DROP OFF, PROCEED TO SEGAETSHO ROAD DROP OFF, PROCEED TO NGQONYELA STREET, DROP OFF, PROCEED TO FOUR-WAY STOP, DROP OFF, PROCEED TO MAIN REEF ROAD IN RANDFONTEIN, TURN LEFT INTO TWEEDE STREET, TURN RIGHT INTO VILLAGE STREET, DROP OFF, PROCEED TO SUTHERLAND STREET, TURN LEFT INTO RANDFONTEIN STATION TAXI RANK, DROP OFF AND LOAD AND RETURN THE SAME ROUTE.
- 7.1.1.2 BEKKERSDAL MAIN TAXI RANK KHOMO-EA-HLABA (Origin), LEEUDOORN MINE TAXI RANK (Destination) -GPWRDMGWTS0511(1001H51001GY00051613)FROM BEKKERSDAL MAIN TAXI RANK, LOAD, TURN RIGHT INTO KHOMO-EA-HLABA STREET, PROCEED TO R28 ROAD, TURN LEFT INTO R28, THEN TURN RIGHT INTO N12, LEADING TO POTCHEFSTROOM, THEN TURN LEFT INTO A PRIVATE ROAD, DROP OFF AND LOAD, PROCEED PASS GLENHARVIE, THEN TURN RIGHT INTO A PRIVATE ROAD LEADING TO LEEUDORN MINE TAXI RANK DROP OFF AND LOAD AND RETURN THE SAME ROUTE.
- 7.1.1.2 WESTONARIA MAIN TAXI RANK (DAVIES STREET) (Origin), VENTERSPOST AND TOWNSHIP PICK UP POINT NEXT TO POST OFFICE (Destination) - GPWRDMGWTS0520(1001GU1001H100050406)FROM WESTONARIA FORBES RANK, LOAD, TURN LEFT INTO FORBES STREET, THEN LEFT INTO CONDRINGTON STREET, THEN RIGHT OVER THE RAILWAY CROSSING, PROCEED AND TURN LEFT INTO VANDERBIJL STREET, PROCEED STRAIGHT TO VENTERPOST MINE, DROP OFF AND LOAD, THEN PROCEED TO VENTERPOST TOWNSHIP, DROP OFF AND LOAD. AND RETURN THE SAME ROUTE.
- 7.1.1.2 WESTONARIA MAIN TAXI RANK (DAVIES STREET) (Origin), LIBANON MINE TAXI RANK (Destination) -GPWRDMGWTS0514(1000VO1001GZ00051614)FROM WESTONARIA DAVIES STREET TAXI RANK, LOAD, TURN LEFT INTO PRESIDENT STYN STREET, TURN RIGHT INTO BOTHA STREET WHICH JOINS BRIDGES STREET, THEN PROCEED STRAIGHT TO LIBANON MINE TAXI RANK. DROP OFF AND LOAD. AND RETURN THE SAME ROUTE
- 7.1.1.2 WESTONARIA MAIN TAXI RANK (DAVIES STREET) (Origin), CARLETONVILLE MAIN TAXI RANK (Destination) -GPWRDMGWTS0528(1000VO10000M10051617)FROM DAVIES STREET TAXI RANK, LOAD, PROCEED INTO ALLEN STREET, TURN RIGHT INTO BOTHA STREET, TURN LEFT INTO LIBANON GOLD MINE PRIVATE ROAD, THEN TURN RIGHT INTO N12 (JOHANNESBURG-POTCHEFSTROOM ROAD), THEN TURN RIGHT INTO R501, PROCEED PASS COROBRICK, DROP OFF, PROCEED TO EAST-DRIEFONTEIN ROAD, DROP OFF, PROCEED TO

WEST-DRIEFONTEIN ROAD, DROP OFF, PROCEED TO FOUR WAY STOP, TURN INTO AGNEW STREET, PROCEED OVER RAILWAY LINE INTO AGATE STREET, PROCEED PASS ANNAN ROAD, THEN TURN INTO ONYX AVENUE, THEN TURN LEFT INTO CARLETONVILLE TAXI RANK, DROP OFF AND LOAD. AND BACK SAME ROUTE.

- 7.1.1.2 BEKKERSDAL MAIN TAXI RANK KHOMO-EA-HLABA (Origin), LIBANON MINE TAXI RANK (Destination) -GPWRDMGWTS0513(1001H51001GZ00050376)FROM BEKEKRSDAL MAIN RANK, LOAD, TURN LEFT INTO KHOMO-EA-HLABA STREET, PROCEED TO R28 ROAD,TURN LEFT INTO R28, TURN RIGHT INTO VANDERBIJL STREET, TURN LEFT AND PROCEED OVER THE RAIL-WAY CROSSING,THEN TURN RIGHT AND LEFT THEN PROCEED STRAIGHT AND TURN RIGHT INTO BRIDGES STREET, PROCEED STRAIGHT TO LIBANON MINE TAXI RANK, DROP OFF AND LOAD RETURN USING SAME ROUTE BACK TO BEKKERSDAL
- 7.1.1.2 BEKKERSDAL MAIN TAXI RANK KHOMO-EA-HLABA (Origin), POORTJIE MAIN TAXI RANK (Destination) -GWRDMGWTS0539(1001H51001H000050377)FROM BEKKERSDAL KHOMO-EA-HLABA TAXI RANK, LOAD, TURN LEFT INTO KHOMO-EA-HLABA STREET, PROCEED AND TURN LEFT INTO R28, PROCEED PASS FOURWAY STOP (JHB-POTCH), PROCEED ON R28 AND ENTER POORTJIE MAIN TAXI RANK, DROP OFF AND LOAD AND BACK USING SAME ROUTE TO BEKKERSDAL VIA WESTONARIA
- 7.1.1.2 BEKKERSDAL MAIN TAXI RANK KHOMO-EA-HLABA (Origin), KLOOF MINE TAXI RANK (Destination) -GPWRDMGWTS0519(1001H51001GX00050378)FROM BEKKERSDAL MAIN RANK INTO KHOMO-EA-HLABA STREET, LOAD, TURN LEFT INTO R28, PROCEED PAST SIMUNYE SETTLEMENT INTO FOURWAY STOP, THEN TURN RIGHT INTO N12, PROCEED TILL PROTEA, DROP OFF AND LOAD ALONG THE ROAD, PROCEED TILL LIBANON PRIVATE ROAD, DROP OFF AND PICK UP ALONG THE ROAD, PROCEED AND TURN LEFT INTO GLENHARVIE PRIVATE ROAD, PROCEED AND TURN LEFT INTO BARNSKLOOF DRIVE, DROP OFF AND PICK UP NEXT TO TOTAL GARAGE, PROCEED AND DROP OFF ALONG THE ROAD TILL STOP SIGN, THEN TURN LEFT INTO WATERSKLOOF STREET, PROCEED PASSING FOUR-WAY STOP, TURN RIGHT INTO BLOMSKLOOF STREET, DROP OFF AND PICK UP AT SPAR, PROCEED AND TURN RIGHT INTO DEVILLIERS KLOOF STREET, DROP OFF AND PICK UP TILL T-JUNCTION, TURN LEFT INTO PROTEA STREET, PROCEED AND DROP OFF/PICK UP TILL PINE STREET AND RETURN THE SAME ROUTE, TURN LEFT INTO GLENHARVIE/KLOOF PRIVATE ROAD, PROCEED PASS KLOOF MINE OFFICES, DROP OFF AND PICK UP ALONG THE ROAD, PROCEED TO THREE WAY STOP AND TURN LEFT INTO KLOOF MINE TAXI RANK, DROP OFF AND LOAD AND BACK THE SAME ROUTE.
- 7.1.1.2 BEKKERSDAL MAIN TAXI RANK KHOMO-EA-HLABA (Origin), ELISBURG MINE TAXI RANK (Destination) -GPWRDMGWTS0518(1000141001GW00050379)FROM BEKKERSDAL MAIN RANK INTO KHOMO-EA-HLABA STREET, LOAD; PROCEED TO R28 ROAD, TURN LEFT INTO R28, THEN PROCEED STRAIGHT AND CROSS THE FOUR WAY STOP, DROP OFF AND PICK UP, THEN TURN RIGHT INTO A ROAD WHICH PASSES HILLSHAVEN, THEN TURN LEFT INTO A ROAD LEADING TOWARD THE MINE AND TURN LEFT INTO A PRIVATE MINE ROAD LEADING TO ELISBURG MINE RANK AND RETURN THE SAME ROUTE
- 7.1.1.2 BEKKERSDAL MAIN TAXI RANK KHOMO-EA-HLABA (Origin), POORTJIE MAIN TAXI RANK (Destination) -GPWRDMGWTS0516(1000141001H000050380)FROM BEKKERSDAL MAIN RANK KHOMO-EA-HLABA STREET, LOAD, TURN LEFT INTO R28, PROCEED PAST SIMUNYE SETTLEMENT, PROCEED PASS FOUR WAY STOP, PROCEED ALONG R28 TO ENGEN GARAGE, DROP OFF AND PICK UP, THEN PROCEED STRAIGHT ALONG A ROAD LEADING TO VEREENIGING THEN TURN LEFT INTO A ROAD LEADING TO POORTJIE TAXI RANK, DROP OFF AND LOAD AND RETURN THE SAME ROUTE.
- 7.1.1.2 WESTONARIA MAIN TAXI RANK (DAVIES STREET) (Origin), WESTERN AREAS MINE MAIN TAXI RANK (Destination) - GPWRDMGWTS0508(1000141001GV00050381)FROM WESTONARIA DAVIES STREET RANK, LOAD, PROCEED INTO PRESIDENT STREET, PROCEED INTO VAN RIEBECK STREET, PROCEED INTO NEPTUNUS STREET, THEN TURN RIGHT INTO R28, PROCEED AND TURN LEFT INTO N12, THEN TURN RIGHT INTO A PRIVATE ROAD LEADING STRAIGHT TO WESTERN AREAS MINE TAXI RANK, DROP OFF AND LOAD AND RETURN THE SAME ROUTE.
- 7.1.1.3 BEKKERSDAL MAIN TAXI RANK KHOMO-EA-HLABA (Origin), KLOOF MINE TAXI RANK (Destination) -GWRDMGWTS0536(1000141001GX00050384)FROM BEKKERSDAL MAIN RANK, LOAD, TURN LEFT INTO KHOMO-EA-HLABA STREET, PROCEED AND TURN LEFT INTO R28, TURN RIGHT INTO N12, THEN TURN LEFT INTO ROAD PASSING GLENHARVIE, THEN TURN LEFT INTO PRIVATE ROAD LEADING STRAIGHT TO KLOOF MINE TAXI RANK, DROP OFF AND LOAD AND RETURN BACK SAME ROUTE
- 7.1.1.3 BEKKERSDAL MAIN TAXI RANK KHOMO-EA-HLABA (Origin), LEEUDOORN MINE TAXI RANK (Destination) -

GPWRDMGWTS0533(1000141001GY00050382)FROM BEKKERSDAL MAIN RANK, LOAD, TURN LEFT INTO KHOMO-EA-HLABA STREET, PROCEED AND TURN LEFT INTO R28, THEN TURN RIGHT INTO N12, TURN LEFT INTO PRIVATE ROAD PASSING GLENHARVIE, THEN TURN RIGHT INTO LEEUDORN MINE TAXI RANK, DROP OFF AND LOAD. AND RETURN SAME ROUTE

- 7.1.1.3 BEKKERSDAL MAIN TAXI RANK KHOMO-EA-HLABA (Origin), LIBANON MINE TAXI RANK (Destination) -GPWRDMGWTS0534(1000141001GZ00050383)FROM BEKEKRSDAL MAIN RANK, LOAD, TURN LEFT INTO KHOMO-EA-HLABA STREET, PROCEED AND TURN LEFT INTO R28, TURN RIGHT INTO VANDERBIJL STREET, TURN LEFT AND PROCEED OVER RAILWAY LINE, TURN RIGHT INTO BRIDGES STREET, THEN PROCEED STRAIGHT TO LIBANON MINE TAXI RANK, DROP OFF AND LOAD RETURN USING SAME ROUTE BACK TO BEKKERSDAL
- 7.1.1.3 BEKKERSDAL MAIN TAXI RANK KHOMO-EA-HLABA (Origin), ELISBURG MINE TAXI RANK (Destination) -GPWRDMGWTS0537(1000141001GW00050386)FROM BEKKERSDAL MAIN RANK, LOAD, TURN LEFT INTO KHOMO-EA-HLABA STREET, PROCEED AND TURN LEFT INTO R28,TURN RIGHT INTO N12, PROCEED STRAIGHT UNTIL TURNING RIGHT INTO ROAD PASSING HILLSHAVEN, TURN LEFT INTO ROAD LEADING TO ELISBURG MINE TAXI RANK, DROP OFF AND LOAD AND RETURN BACK TO BEKKERSDAL PASS WESTONARIA
- 7.1.1.3 BEKKERSDAL MAIN TAXI RANK KHOMO-EA-HLABA (Origin), CARLETONVILLE MAIN TAXI RANK (Destination) -GPWRDMGWTS0535(10001410000M10050385)FROM BEKKERSDAL MAIN RANK, LOAD, TURN LEFT INTO KHOMO-EA-HLABA STREET, PROCEED AND TURN LEFT INTO R28, PROCEED TILL FOUR-WAY STOP (JHB-POTCH), TURN RIGHT INTO N12 WEST, PROCEED AND TURN RIGHT INTO R501, PROCEED UNTIL FOUR-WAY STOP, TURN RIGHT INTO ADNEW STREET, PROCEED OVER RAILWAY LINE INTO AGATE STREET, PROCEED ACROSS ANNAN ROAD, PROCEED INTO ONXY AVENUE, THEN TURN LEFT INTO CARLETONVILLE TAXI RANK, DROP OFF AND LOAD AND BACK THE SAME ROUTE

3) MOUNTAINRACE ROAD, P.O BOX 81,

Gazette Number: WR30 (18 Apr 2012)

Association

5) 1 x 14 (Seating)

5) 1 x 13 (Seating)

MAGALIESBURG, 1791 Magaliesburg Rural Taxi

3) P O BOX 1615, KRUGERSDORP, KRUGERSDORP, 1740 Magaliesburg Rural Taxi Association

Gazette Number: WR30 (18 Apr 2012)

- 1) AOGPGP0110655 2) WN Mmesi 5802045354085 6
- 4) not available New OL
- 6)
- 7.1.) Proposed List of Routes
- 7.1.1.) Minibus taxi-type service
- 7.1.1.1. MAGALIES MAIN TAXI RANK (R24) (Origin), RANDFONTEIN STATION MAIN TAXI RANK (Destination) -GPWRDM(MARUTA)1303(1000C01001G110154503)FROM MAGALIESBURG MAIN TAXI RANK, LOAD, TURN LEFT INTO FIRST STREET, TURN RIGHT INTO R509, PROCEED INTO R24, TURN RIGHT INTO ORIENT RAIL ROAD, PROCEED STRAIGHT TO BRAANDVLEI, PROCEED STRAIGHT TO BOTHA STREET, TURN LEFT INTO LAZAR AVENUE, TURN RIGHT INTO STEPET, TURN RIGHT INTO SUTHERLAND STREET, TURN LEFT INTO STATION STREET INTO RANDFONTEIN STATION MAIN TAXI RANK, DROP OFF AND LOAD. RETURN BACK ON SAME ROUTE
- 7.1.1.2. MAGALIESBURG MAIN TAXI RANK (Origin), KRUGERSDORP MAIN TAXI RANK (LUIPAARD STREET) (Destination) -GPWRDM(MARUTA)1304(1001GK1000CF00154505)FROM MAGALIESBURG TOWNSHIP FOURWAY STOP ON SCHOEMAN AND RELEBOGILE STREETS, LOAD, PROCEED STRAIGHT INTO SCHOEMAN STREET, TURN LEFT INTO R509, PROCEED TO MAGALIESBURG MAIN TAXI RANK DROP OFF AND LOAD, PROCEED BACK INTO R509, PROCEED TO R24, PROCEED TO ORIENT HILLS DROP OFF AND LOAD, PROCEED TO TARALTON DROP OFF ONLY, PROCEED TO WATERVAL DROP OFF ONLY, PROCEED AND TURN RIGHT INTO KUIPAARD STREET AND TURN RIGHT INTO KRUGERSDORP MAIN TAXI RANK ON LUIPAARD STREET, DROP OFF AND LOAD, RETURN BACK ON SAME ROUTE TO MAGALIESBURG FOURWAY STOP ON SCHOEMAN AND RELEBOGILE STREET
- 1) AOGPGP0110707 2) ROBERT PHIRI 6106105371081
- 3 4) not available New OL
- 6)
- 0)
- 7.1.) Proposed List of Routes
- 7.1.1.) Minibus taxi-type service
- 7.1.1.1. MAGALIESBURG MAIN TAXI RANK (Origin), KRUGERSDORP MAIN TAXI RANK (LUIPAARD STREET) (Destination) -GPWRDM(MARUTA)1304(1001GK1000CF00154505)FROM MAGALIESBURG TOWNSHIP FOURWAY STOP ON SCHOEMAN AND RELEBOGILE STREETS, LOAD, PROCEED STRAIGHT INTO SCHOEMAN STREET, TURN LEFT INTO R509, PROCEED TO MAGALIESBURG MAIN TAXI RANK DROP OFF AND LOAD, PROCEED BACK INTO R509, PROCEED TO R24, PROCEED TO ORIENT HILLS DROP OFF AND LOAD, PROCEED TO TARALTON DROP OFF ONLY, PROCEED TO WATERVAL DROP OFF ONLY, PROCEED AND TURN RIGHT INTO LUIPAARD STREET AND TURN RIGHT INTO KRUGERSDORP MAIN TAXI RANK ON LUIPAARD STREET, DROP OFF AND LOAD, RETURN BACK ON SAME ROUTE TO MAGALIESBURG FOURWAY STOP ON SCHOEMAN AND RELEBOGILE STREET
- 7.1.1.2. MAGALIES MAIN TAXI RANK (R24) (Origin), RANDFONTEIN STATION MAIN TAXI RANK (Destination) -GPWRDM(MARUTA)1303(1000C01001G110154503)FROM MAGALIESBURG MAIN TAXI RANK, LOAD, TURN LEFT INTO FIRST STREET, TURN RIGHT INTO R509, PROCEED INTO R24, TURN RIGHT INTO ORIENT RAIL ROAD, PROCEED STRAIGHT TO BRAANDVLEI, PROCEED STRAIGHT TO BOTHA STREET, TURN LEFT INTO LAZAR AVENUE, TURN RIGHT INTO STEP STREET, TURN RIGHT INTO SUTHERLAND STREET, TURN LEFT INTO STATION STREET INTO RANDFONTEIN STATION MAIN TAXI RANK, DROP OFF AND LOAD. RETURN BACK ON SAME ROUTE

1) AOGPGP0110708 2) ROBERT PHIRI 6106105371081 5	 P O BOX 1615, KRUGERSDORP, KRUGERSDORP, 1740 Magaliesburg Rural Taxi Association
4) not available New OL	5) 1 x 13 (Seating)
6)	Gazette Number: WR30 (18 Apr 2012)
7.1.) Proposed List of Routes	

7.1.1.) Minibus taxi-type service

7.1.1.1. MAGALIESBURG MAIN TAXI RANK (Origin), KRUGERSDORP MAIN TAXI RANK (LUIPAARD STREET) (Destination) -GPWRDM(MARUTA)1304(1001GK1000CF00154505)FROM MAGALIESBURG TOWNSHIP FOURWAY STOP ON SCHOEMAN AND RELEBOGILE STREETS, LOAD, PROCEED STRAIGHT INTO SCHOEMAN STREET, TURN LEFT INTO R509, PROCEED TO MAGALIESBURG MAIN TAXI RANK DROP OFF AND LOAD, PROCEED BACK INTO R509, PROCEED TO R24, PROCEED TO ORIENT HILLS DROP OFF AND LOAD, PROCEED TO TARALTON DROP OFF ONLY, PROCEED TO WATERVAL DROP OFF ONLY, PROCEED AND TURN RIGHT INTO LUIPAARD STREET AND TURN RIGHT INTO KRUGERSDORP MAIN TAXI RANK ON LUIPAARD STREET, DROP OFF AND LOAD. RETURN BACK ON SAME ROUTE TO MAGALIESBURG FOURWAY STOP ON SCHOEMAN AND RELEBOGILE STREET

7.1.1.2. MAGALIES MAIN TAXI RANK (R24) (Origin), RANDFONTEIN STATION MAIN TAXI RANK (Destination) -GPWRDM(MARUTA)1303(1000C01001G110154503)FROM MAGALIESBURG MAIN TAXI RANK, LOAD, TURN LEFT INTO FIRST STREET, TURN RIGHT INTO R509, PROCEED INTO R24, TURN RIGHT INTO ORIENT RAIL ROAD, PROCEED STRAIGHT TO BRAANDVLEI, PROCEED STRAIGHT TO BOTHA STREET, TURN LEFT INTO LAZAR AVENUE, TURN RIGHT INTO STEP STREET, TURN RIGHT INTO SUTHERLAND STREET, TURN LEFT INTO STATION STREET INTO RANDFONTEIN STATION MAIN TAXI RANK, DROP OFF AND LOAD. RETURN BACK ON SAME ROUTE

1) AOGPGP0110750 2) AL Malatsi 5310315595080	 PO BOX 721, MAGALIESBURG, MAGALIESBUERG,
7	1791 Magaliesburg Rural Taxi Association
4) not available New OL	5) 1 x 14 (Seating)
6)	Gazette Number: WR30 (18 Apr 2012)

- 7.1.) Proposed List of Routes
- 7.1.1.) Minibus taxi-type service
- 7.1.1.1. MAGALIES MAIN TAXI RANK (R24) (Origin), RANDFONTEIN STATION MAIN TAXI RANK (Destination) -GPWRDM(MARUTA)1303(1000C01001G110154503)FROM MAGALIESBURG MAIN TAXI RANK, LOAD, TURN LEFT INTO FIRST STREET, TURN RIGHT INTO R509, PROCEED INTO R24, TURN RIGHT INTO ORIENT RAIL ROAD, PROCEED STRAIGHT TO BRAANDVLEI, PROCEED STRAIGHT TO BOTHA STREET, TURN LEFT INTO LAZAR AVENUE, TURN RIGHT INTO STEP STREET, TURN RIGHT INTO SUTHERLAND STREET, TURN LEFT INTO STATION STREET INTO RANDFONTEIN STATION MAIN TAXI RANK, DROP OFF AND LOAD. RETURN BACK ON SAME ROUTE
- 7.1.1.2. MAGALIESBURG MAIN TAXI RANK (Origin), KRUGERSDORP MAIN TAXI RANK (LUIPAARD STREET) (Destination) -GPWRDM(MARUTA)1304(1001GK1000CF00154505)FROM MAGALIESBURG TOWNSHIP FOURWAY STOP ON SCHOEMAN AND RELEBOGILE STREETS, LOAD, PROCEED STRAIGHT INTO SCHOEMAN STREET, TURN LEFT INTO R509, PROCEED TO MAGALIESBURG MAIN TAXI RANK DROP OFF AND LOAD, PROCEED BACK INTO R509, PROCEED TO R24, PROCEED TO ORIENT HILLS DROP OFF AND LOAD, PROCEED TO TARALTON DROP OFF ONLY, PROCEED TO WATERVAL DROP OFF ONLY, PROCEED AND TURN RIGHT INTO LUIPAARD STREET AND TURN RIGHT INTO KRUGERSDORP MAIN TAXI RANK ON LUIPAARD STREET, DROP OFF AND LOAD. RETURN BACK ON SAME ROUTE TO MAGALIESBURG FOURWAY STOP ON SCHOEMAN AND RELEBOGILE STREET

1) AOGPGP0110750 2) FE DHLADHLA 5512215233080	 PORTION 33, FARM STEENKOPPIES,
8	MAGALIESBURG, 1791 Magaliesburg Rural Taxi
4) not available New OL6)	Association 5) 1 x 14 (Seating) Gazette Number: WR30 (18 Apr 2012)

7.1.) Proposed List of Routes

- 7.1.1.) Minibus taxi-type service
- 7.1.1.1. MAGALIESBURG MAIN TAXI RANK (Origin), KRUGERSDORP MAIN TAXI RANK (LUIPAARD STREET) (Destination) -GPWRDM(MARUTA)1304(1001GK1000CF00154505)FROM MAGALIESBURG TOWNSHIP FOURWAY STOP ON SCHOEMAN AND RELEBOGILE STREETS, LOAD, PROCEED STRAIGHT INTO SCHOEMAN STREET, TURN LEFT INTO R509, PROCEED TO MAGALIESBURG MAIN TAXI RANK DROP OFF AND LOAD, PROCEED BACK INTO R509, PROCEED TO R24, PROCEED TO ORIENT HILLS DROP OFF AND LOAD, PROCEED TO TARALTON DROP OFF ONLY, PROCEED TO WATERVAL DROP OFF ONLY, PROCEED AND TURN RIGHT INTO LUIPAARD STREET AND TURN RIGHT INTO KRUGERSDORP MAIN TAXI RANK ON LUIPAARD STREET, DROP OFF AND LOAD, RETURN BACK ON SAME ROUTE TO MAGALIESBURG FOURWAY STOP ON SCHOEMAN AND RELEBOGILE STREET
- 7.1.1.2. MAGALIES MAIN TAXI RANK (R24) (Origin), RANDFONTEIN STATION MAIN TAXI RANK (Destination) -GPWRDM(MARUTA)1303(1000C01001G110154503)FROM MAGALIESBURG MAIN TAXI RANK, LOAD, TURN LEFT INTO FIRST STREET, TURN RIGHT INTO R509, PROCEED INTO R24, TURN RIGHT INTO ORIENT RAIL ROAD, PROCEED STRAIGHT TO BRAANDVLEI, PROCEED STRAIGHT TO BOTHA STREET, TURN LEFT INTO LAZAR AVENUE, TURN RIGHT INTO STEP STREET, TURN RIGHT INTO SUTHERLAND STREET, TURN LEFT INTO STATION STREET INTO RANDFONTEIN STATION MAIN TAXI RANK, DROP OFF AND LOAD. RETURN BACK ON SAME ROUTE

- 1) AOGPGP0110751 2) RS TSHEGANG 5410025683083 2
- 4) not available New OL
- 6)
 -)
- 7.1.) Proposed List of Routes
- 7.1.1.) Minibus taxi-type service

- PORTION 33, FARM STEENKOPIES, MAGALIESBURG, 1791 Magaliesburg Rural Taxi Association
 A w44 (Operation)
- 5) 1 x 14 (Seating)
- Gazette Number: WR30 (18 Apr 2012)
- 7.1.1.1. MAGALIES MAIN TAXI RANK (R24) (Origin), RANDFONTEIN STATION MAIN TAXI RANK (Destination) -GPWRDM(MARUTA)1303(1000C01001G110154503)FROM MAGALIESBURG MAIN TAXI RANK, LOAD, TURN LEFT INTO FIRST STREET, TURN RIGHT INTO R509, PROCEED INTO R24, TURN RIGHT INTO ORIENT RAIL ROAD, PROCEED STRAIGHT TO BRAANDVLEI, PROCEED STRAIGHT TO BOTHA STREET, TURN LEFT INTO LAZAR AVENUE, TURN RIGHT INTO STEP STREET, TURN RIGHT INTO SUTHERLAND STREET, TURN LEFT INTO STATION STREET INTO RANDFONTEIN STATION MAIN TAXI RANK, DROP OFF AND LOAD. RETURN BACK ON SAME ROUTE
- 7.1.1.2. MAGALIESBURG MAIN TAXI RANK (Origin), KRUGERSDORP MAIN TAXI RANK (LUIPAARD STREET) (Destination) -GPWRDM(MARUTA)1304(1001GK1000CF00154505)FROM MAGALIESBURG TOWNSHIP FOURWAY STOP ON SCHOEMAN AND RELEBOGILE STREETS, LOAD, PROCEED STRAIGHT INTO SCHOEMAN STREET, TURN LEFT INTO R509, PROCEED TO MAGALIESBURG MAIN TAXI RANK DROP OFF AND LOAD, PROCEED BACK INTO R509, PROCEED TO R24, PROCEED TO ORIENT HILLS DROP OFF AND LOAD, PROCEED TO TARALTON DROP OFF ONLY, PROCEED TO WATERVAL DROP OFF ONLY, PROCEED AND TURN RIGHT INTO LUIPAARD STREET AND TURN RIGHT INTO KRUGERSDORP MAIN TAXI RANK ON LUIPAARD STREET, DROP OFF AND LOAD, RETURN BACK ON SAME ROUTE TO MAGALIESBURG FOURWAY STOP ON SCHOEMAN AND RELEBOGILE STREET

- 1) AOGPGP0110795 2) AA HAMEL 7106285472088 6
- 3) 16260 stand, extension 12, kagiso, 1754 Magaliesburg Rural Taxi Association
 5) 1 x 13 (Seating)

4) not available New OL

Gazette Number: WR30 (18 Apr 2012)

.

6)

- 7.1.) Proposed List of Routes
- 7.1.1.) Minibus taxi-type service
- 7.1.1.1. MAGALIES MAIN TAXI RANK (R24) (Origin), RANDFONTEIN STATION MAIN TAXI RANK (Destination) -GPWRDM(MARUTA)1303(1000C01001G110154503)FROM MAGALIESBURG MAIN TAXI RANK, LOAD, TURN LEFT INTO FIRST STREET, TURN RIGHT INTO R509, PROCEED INTO R24, TURN RIGHT INTO ORIENT RAIL ROAD, PROCEED STRAIGHT TO BRAANDVLEI, PROCEED STRAIGHT TO BOTHA STREET, TURN LEFT INTO LAZAR AVENUE, TURN RIGHT INTO STEP STREET, TURN RIGHT INTO SUTHERLAND STREET, TURN LEFT INTO STATION STREET INTO RANDFONTEIN STATION MAIN TAXI RANK, DROP OFF AND LOAD. RETURN BACK ON SAME ROUTE
- 7.1.1.2. MAGALIESBURG MAIN TAXI RANK (Origin), KRUGERSDORP MAIN TAXI RANK (LUIPAARD STREET) (Destination) -GPWRDM(MARUTA)1304(1001GK1000CF00154505)FROM MAGALIESBURG TOWNSHIP FOURWAY STOP ON SCHOEMAN AND RELEBOGILE STREETS, LOAD, PROCEED STRAIGHT INTO SCHOEMAN STREET, TURN LEFT INTO R509, PROCEED TO MAGALIESBURG MAIN TAXI RANK DROP OFF AND LOAD, PROCEED BACK INTO R509, PROCEED TO R24, PROCEED TO ORIENT HILLS DROP OFF AND LOAD, PROCEED TO TARALTON DROP OFF ONLY, PROCEED TO WATERVAL DROP OFF ONLY, PROCEED AND TURN RIGHT INTO LUIPAARD STREET AND TURN RIGHT INTO KRUGERSDORP MAIN TAXI RANK ON LUIPAARD STREET, DROP OFF AND LOAD. RETURN BACK ON SAME ROUTE TO MAGALIESBURG FOURWAY STOP ON SCHOEMAN AND RELEBOGILE STREET

1) AOGPGP0199060 2) WN Mmesi 5802045354085	 MOUNTAINRACE ROAD, P.O BOX 81, MAGALIESBURG, 1791 Magaliesburg Rural Taxi Association
4) not available New OL	5) 1 x 14 (Seating)
6)	Gazette Number: WR30 (18 Apr 2012)

- 7.1.) Proposed List of Routes
- 7.1.1.) Minibus taxi-type service
- 7.1.1.1. MAGALIES MAIN TAXI RANK (R24) (Origin), RANDFONTEIN STATION MAIN TAXI RANK (Destination) -GPWRDM(MARUTA)1303(1000C01001G110154503)FROM MAGALIESBURG MAIN TAXI RANK, LOAD, TURN LEFT INTO FIRST STREET, TURN RIGHT INTO R509, PROCEED INTO R24, TURN RIGHT INTO ORIENT RAIL ROAD, PROCEED STRAIGHT TO BRAANDVLEI, PROCEED STRAIGHT TO BOTHA STREET, TURN LEFT INTO LAZAR AVENUE, TURN RIGHT INTO STEP STREET, TURN RIGHT INTO SUTHERLAND STREET, TURN LEFT INTO STATION STREET INTO RANDFONTEIN STATION MAIN TAXI RANK, DROP OFF AND LOAD. RETURN BACK ON SAME ROUTE
- 7.1.1.2. MAGALIESBURG MAIN TAXI RANK (Origin), KRUGERSDORP MAIN TAXI RANK (LUIPAARD STREET) (Destination) -GPWRDM(MARUTA)1304(1001GK1000CF00154505)FROM MAGALIESBURG TOWNSHIP FOURWAY STOP ON SCHOEMAN AND RELEBOGILE STREETS, LOAD, PROCEED STRAIGHT INTO SCHOEMAN STREET, TURN LEFT INTO R509, PROCEED TO MAGALIESBURG MAIN TAXI RANK DROP OFF AND LOAD, PROCEED BACK INTO R509, PROCEED TO R24, PROCEED TO ORIENT HILLS DROP OFF AND LOAD, PROCEED TO TARALTON DROP OFF ONLY, PROCEED TO WATERVAL DROP OFF ONLY, PROCEED AND TURN RIGHT INTO LUIPAARD STREET AND TURN RIGHT INTO KRUGERSDORP MAIN TAXI RANK ON LUIPAARD STREET, DROP OFF AND LOAD. RETURN BACK ON SAME ROUTE TO MAGALIESBURG FOURWAY STOP ON SCHOEMAN AND RELEBOGILE STREET

1) AOGPGP0199062 2) ND MASISI 5809025776088	 P.O BOX 2, MAGALISBURG, KRUGERSDORP, 1791 Magaliesburg Rural Taxi Association
4) not available New OL	5) 1 x 14 (Seating)
6)	Gazette Number: WR30 (18 Apr 2012)

7.1.) Proposed List of Routes

7.1.1.) Minibus taxi-type service

7.1.1.1. MAGALIESBURG MAIN TAXI RANK (Origin), KRUGERSDORP MAIN TAXI RANK (LUIPAARD STREET) (Destination) -GPWRDM(MARUTA)1304(1001GK1000CF00154505)FROM MAGALIESBURG TOWNSHIP FOURWAY STOP ON SCHOEMAN AND RELEBOGILE STREETS, LOAD, PROCEED STRAIGHT INTO SCHOEMAN STREET, TURN LEFT INTO R509, PROCEED TO MAGALIESBURG MAIN TAXI RANK DROP OFF AND LOAD, PROCEED BACK INTO R509, PROCEED TO R24, PROCEED TO ORIENT HILLS DROP OFF AND LOAD, PROCEED TO TARALTON DROP OFF ONLY, PROCEED TO WATERVAL DROP OFF ONLY, PROCEED AND TURN RIGHT INTO LUIPAARD STREET AND TURN RIGHT INTO KRUGERSDORP MAIN TAXI RANK ON LUIPAARD STREET, DROP OFF AND LOAD. RETURN BACK ON SAME ROUTE TO MAGALIESBURG FOURWAY STOP ON SCHOEMAN AND RELEBOGILE STREET

7.1.1.2. MAGALIES MAIN TAXI RANK (R24) (Origin), RANDFONTEIN STATION MAIN TAXI RANK (Destination) -GPWRDM(MARUTA)1303(1000C01001G110154503)FROM MAGALIESBURG MAIN TAXI RANK, LOAD, TURN LEFT INTO FIRST STREET, TURN RIGHT INTO R509, PROCEED INTO R24, TURN RIGHT INTO ORIENT RAIL ROAD, PROCEED STRAIGHT TO BRAANDVLEI, PROCEED STRAIGHT TO BOTHA STREET, TURN LEFT INTO LAZAR AVENUE, TURN RIGHT INTO STEP STREET, TURN RIGHT INTO SUTHERLAND STREET, TURN LEFT INTO STATION STREET INTO RANDFONTEIN STATION MAIN TAXI RANK, DROP OFF AND LOAD. RETURN BACK ON SAME ROUTE

1) AOGPGP019906	5 2) AL Malatsi 5310315595080	3) PO BOX 721, MAGALIESBURG, MAGALIESBUERG, 1791 Magaliesburg Rural Taxi Association	
4) not available 6)	New OL	5) 1 x 14 (Seating) Gazette Number: WR30 (18 Apr 2012)	

- 7.1.) Proposed List of Routes
- 7.1.1.) Minibus taxi-type service
- 7.1.1.1. MAGALIES MAIN TAXI RANK (R24) (Origin), RANDFONTEIN STATION MAIN TAXI RANK (Destination) -GPWRDM(MARUTA)1303(1000C01001G110154503)FROM MAGALIESBURG MAIN TAXI RANK, LOAD, TURN LEFT INTO FIRST STREET, TURN RIGHT INTO R509, PROCEED INTO R24, TURN RIGHT INTO ORIENT RAIL ROAD, PROCEED STRAIGHT TO BRAANDVLEI, PROCEED STRAIGHT TO BOTHA STREET, TURN LEFT INTO LAZAR AVENUE, TURN RIGHT INTO STEP STREET, TURN RIGHT INTO SUTHERLAND STREET, TURN LEFT INTO STATION STREET INTO RANDFONTEIN STATION MAIN TAXI RANK, DROP OFF AND LOAD. RETURN BACK ON SAME ROUTE
- 7.1.1.2. MAGALIESBURG MAIN TAXI RANK (Origin), KRUGERSDORP MAIN TAXI RANK (LUIPAARD STREET) (Destination) -GPWRDM(MARUTA)1304(1001GK1000CF00154505)FROM MAGALIESBURG TOWNSHIP FOURWAY STOP ON SCHOEMAN AND RELEBOGILE STREETS, LOAD, PROCEED STRAIGHT INTO SCHOEMAN STREET, TURN LEFT INTO R509, PROCEED TO MAGALIESBURG MAIN TAXI RANK DROP OFF AND LOAD, PROCEED BACK INTO R509, PROCEED TO R24, PROCEED TO ORIENT HILLS DROP OFF AND LOAD, PROCEED TO TARALTON DROP OFF ONLY, PROCEED TO WATERVAL DROP OFF ONLY, PROCEED AND TURN RIGHT INTO LUIPAARD STREET AND TURN RIGHT INTO KRUGERSDORP MAIN TAXI RANK ON LUIPAARD STREET, DROP OFF AND LOAD. RETURN BACK ON SAME ROUTE TO MAGALIESBURG FOURWAY STOP ON SCHOEMAN AND RELEBOGILE STREET

5) 1 x 14 (Seating)

3) 1413 MADIKIZELA STR, ZENZELA, RANDFONTEIN,

1759 Magaliesburg Rural Taxi Association

Gazette Number: WR30 (18 Apr 2012)

1) AOGPGP0199067 2) A MODISE 5606225345080

4) not available New OL

6)

7.1.) Proposed List of Routes

7.1.1.) Minibus taxi-type service

- 7.1.1.1. MAGALIESBURG MAIN TAXI RANK (Origin), KRUGERSDORP MAIN TAXI RANK (LUIPAARD STREET) (Destination) -GPWRDM(MARUTA)1304(1001GK1000CF00154505)FROM MAGALIESBURG TOWNSHIP FOURWAY STOP ON SCHOEMAN AND RELEBOGILE STREETS, LOAD, PROCEED STRAIGHT INTO SCHOEMAN STREET, TURN LEFT INTO R509, PROCEED TO MAGALIESBURG MAIN TAXI RANK DROP OFF AND LOAD, PROCEED BACK INTO R509, PROCEED TO R24, PROCEED TO ORIENT HILLS DROP OFF AND LOAD, PROCEED TO TARALTON DROP OFF ONLY, PROCEED TO WATERVAL DROP OFF ONLY, PROCEED AND TURN RIGHT INTO LUIPAARD STREET AND TURN RIGHT INTO KRUGERSDORP MAIN TAXI RANK ON LUIPAARD STREET, DROP OFF AND LOAD. RETURN BACK ON SAME ROUTE TO MAGALIESBURG FOURWAY STOP ON SCHOEMAN AND RELEBOGILE STREET
- 7.1.1.2. MAGALIES MAIN TAXI RANK (R24) (Origin), RANDFONTEIN STATION MAIN TAXI RANK (Destination) -GPWRDM(MARUTA)1303(1000C01001G110154503)FROM MAGALIESBURG MAIN TAXI RANK, LOAD, TURN LEFT INTO FIRST STREET, TURN RIGHT INTO R509, PROCEED INTO R24, TURN RIGHT INTO ORIENT RAIL ROAD, PROCEED STRAIGHT TO BRAANDVLEI, PROCEED STRAIGHT TO BOTHA STREET, TURN LEFT INTO LAZAR AVENUE, TURN RIGHT INTO STEP STREET, TURN RIGHT INTO SUTHERLAND STREET, TURN LEFT INTO STATION STREET INTO RANDFONTEIN STATION MAIN TAXI RANK, DROP OFF AND LOAD. RETURN BACK ON SAME ROUTE

- 1) AOGPGP0199069 2) J.J SHABALALA 7503135447080
- 3) 262 THEMBALETHU STREET, MAGALIESBURG, RUSTERNBURG, 1991 Magaliesburg Rural Taxi Association
 5) 1 x 14 (Seating)

Gazette Number: WR30 (18 Apr 2012)

- 4) not available New OL
- 6)
- 7.1.) Proposed List of Routes
- 7.1.1.) Minibus taxi-type service
- 7.1.1.1. MAGALIES MAIN TAXI RANK (R24) (Origin), RANDFONTEIN STATION MAIN TAXI RANK (Destination) -GPWRDM(MARUTA)1303(1000C01001G110154503)FROM MAGALIESBURG MAIN TAXI RANK, LOAD, TURN LEFT INTO FIRST STREET, TURN RIGHT INTO R509, PROCEED INTO R24, TURN RIGHT INTO ORIENT RAIL ROAD, PROCEED STRAIGHT TO BRAANDVLEI, PROCEED STRAIGHT TO BOTHA STREET, TURN LEFT INTO LAZAR AVENUE, TURN RIGHT INTO STEP STREET, TURN RIGHT INTO SUTHERLAND STREET, TURN LEFT INTO STATION STREET INTO RANDFONTEIN STATION MAIN TAXI RANK, DROP OFF AND LOAD. RETURN BACK ON SAME ROUTE
- 7.1.1.2. MAGALIESBURG MAIN TAXI RANK (Origin), KRUGERSDORP MAIN TAXI RANK (LUIPAARD STREET) (Destination) -GPWRDM(MARUTA)1304(1001GK1000CF00154505)FROM MAGALIESBURG TOWNSHIP FOURWAY STOP ON SCHOEMAN AND RELEBOGILE STREETS, LOAD, PROCEED STRAIGHT INTO SCHOEMAN STREET, TURN LEFT INTO R509, PROCEED TO MAGALIESBURG MAIN TAXI RANK DROP OFF AND LOAD, PROCEED BACK INTO R509, PROCEED TO R24, PROCEED TO ORIENT HILLS DROP OFF AND LOAD, PROCEED TO TARALTON DROP OFF ONLY, PROCEED TO WATERVAL DROP OFF ONLY, PROCEED AND TURN RIGHT INTO LUIPAARD STREET AND TURN RIGHT INTO KRUGERSDORP MAIN TAXI RANK ON LUIPAARD STREET, DROP OFF AND LOAD, RETURN BACK ON SAME ROUTE TO MAGALIESBURG FOURWAY STOP ON SCHOEMAN AND RELEBOGILE STREET

- 1) AOGPGP0110220 2) E MOKATI 5502240312082
- 4) not available New OL
- 6)

- 3) P O BOX 937, WESTONARIA, CARLTONVILLE, 1780 Poortjie Taxi Association
- 5) 1 x 13 (Seating)
- Gazette Number: WR30 (18 Apr 2012)

- 7.1.) Proposed List of Routes
- 7.1.1.) Minibus taxi-type service
- 7.1.1.1. ELSBURG MINE MAIN TAXI RANK (Origin), ZULWINI MINE MAIN TAXI RANK (Destination) -GPWRDMPOTA1501(1001FL1001FM00050222)FROM ELSBURG MINE MAIN TAXI RANK, LOAD, TURN LEFT INTO THE MINE MAIN ROAD, TURN LEFT INTO KLOOF ROAD, TURN LEFT INTO FOCHVILLE ROAD, DROP OFF AND LOAD AT FUNANI STORES, PROCEED ON FOCHVILLE ROAD TO MAKHULU STORES DROP OFF AND LOAD, PROCEED ON FOCHVILLE ROAD TO THUSANANI INFORMAL SETTLEMENT, DROP OFF AND LOAD, PROCEED ON FOCHVILLE ROAD TO JOHANNES PLOT, DROP OFF AND LOAD, PROCEED ON FOCHVILLE ROAD TO MUSIWAWA FARM, DROP OFF AND LOAD, PROCEED ON FOCHVILLE ROAD TO PROCEED ON R28 TO BASEL ORE GARAGE, DROP OFF AND LOAD, PROCEED ON R28 AND TURN RIGHT TO ZULWINI MINE MAIN STREET, PROCEED ON THE ZULWINI MINE MAIN STREET TO TAVLAND FARM, DROP OFF AND LOAD, PROCEED ON ZULWINI MINE MAIN ROAD, TURN RIGHT AND PASS ZULWINI MINE MAIN GATE INTO THE ZULWINI MINE MAIN TAXI RANK, DROP OFF AND LOAD. RETURN BACK ON THE SAME ROUTE
- 7.1.1.2. POORTJIE MAIN TAXI RANK (Origin), EVATON SHOPPING COMPLEX MAIN TAXI RANK (Destination) -GPWRDMPOTA1507(1001FN1001FV00050223)FROM POORTJIE MAIN TAXI RANK, LOAD, TURN LEFT INTO POORTJIE MAIN STREET, PROCEED TO THUSA SECHABA SECONDARY SCHOOL, PROCEED INTO MAIN STREET, TURN LEFT INTO R28, PROCEED TO FOCHVILLE AND GRASMERE JUNCTION, PROCEED TO BEVERLY HILLS STREET, DROP OFF AND LOAD AT TOTAL GARAGE, PROCEED TO THE (NEW SHOPPING MALL) DROP OFF AND LOAD, PROCEED AND CROSS GOLDEN HIGHWAY, TURN RIGHT INTO MOSHOESHOE STREET AT FOURWAY STOP, PROCEED TO EVATON SHOPPING COMPLEX, DROP OFF AND LOAD, AND RETURN ON THE SAME ROUTE
- 7.1.1.3. GRASMERE AND FOCHVILLE JUCTION TAXI RANK (Origin), VEREENIGING TAXIDO JUCTION MAIN TAXI RANK (Destination) - GPWRDMPOTA1503A(1001FQ1001FR00050224)FROM GRASMERE AND FOCHVILLE JUNCTION TAXI RANK, LOAD, PROCEED TO BEVERLY HILLS, TURN RIGHT INTO GOLDEN HIGHWAY AT JUNCTION, TURN LEFT INTO BAKONSFIELD ROAD, PROCEED TO SHARPVILLE JUNCTION, DROP OFF, PROCEED TO VEREENIGING TAXIDO JUNCTION MAIN TAXI RANK, DROP OFF AND LOAD. AND BACK THE SAME ROUTE
- 7.1.1.4. POORTJIE MAIN TAXI RANK (Origin), VEREENIGING TAXIDO JUCTION MAIN TAXI RANK (Destination) -GPWRDMPOTA1503(1001FN1001FR00050225)FROM POORTJIE MAIN TAXI RANK, LOAD, TURN LEFT INTO POORTJIE MAIN STREET, PROCEED TO THUSA SECHABA SECONDARY SCHOOL, PROCEED ON MAIN STREET, TURN LEFT INTO R28, PROCEED AND PASS FOCHVILLE AND GRASMERE JUNCTION, PROCEED TO BEVERLY HILLS, TURN RIGHT INTO GOLDEN HIGHWAY AT JUNCTION, TURN LEFT INTO BAKONSFIELD ROAD, PROCEED TO SHARPVILLE JUNCTION, DROP OFF, PROCEED TO VEREENIGING TAXIDO JUNCTION MAIN TAXI RANK, DROP OFF AND LOAD

AND BACK THE SAME ROUTE

- 7.1.1.5. POORTJIE MAIN TAXI RANK (Origin), LENASIA MAIN TAXI RANK (JOHANNESBURG) (Destination) -GPWRDMPOTA1510(1001FN1001FY10050226)FROM POORTJIE MAIN TAXI RANK, LOAD, TURN LEFT INTO POORTJIE MAIN STREET, PROCEED TO THUSA SECHABA SECONDARY SCHOOL, PROCEED TO POORTJIE MAIN STREET, TURN RIGHT INTO R28, PROCEED ON R28, TURN RIGHT INTO LENASIA ROAD (R558), PROCEED TO ELSFONTEIN, DROP OFF AND LOAD, PROCEED TO HILTONIA, DROP OFF AND LOAD, PROCEED TO LAWLEY TOWNSHIP, DROP OFF, PROCEED TO LAWLEY RAIWAY STATION, DROP OFF, PROCEED TO LENASIA ROSE AVENUE MAIN TAXI RANK, DROP OFF AND LOAD.RETURN BACK THE SAME ROUTE
- 7.1.1.6. POORTJIE MAIN TAXI RANK (Origin), BEKKERSDAL MAIN TAXI RANK (Destination) -GPWRDMPOTA1504(1001FN1001FS00050227)FROM POORTJIE MAIN TAXI RANK, LOAD, TURN LEFT INTO POORTJIE MAIN STREET, PROCEED TO THUSA SECHABA SECONDARY SCHOOL, TURN RIGHT INTO R28, PROCEED ON R28 TO JACHTFONTEIN, DROP OFF AND LOAD, PROCEED TO ROOISTAD, DROP OFF AND LOAD, PROCEED TO PAPALALA, DROP OFF AND LOAD, PROCEED TO FOCHTVILLE JUNCTION, DROP OFF AND LOAD, PROCEED BASEL ORE MOTORS, DROP OFF AND LOAD, PROCEED TO HILLSHEAVEN, DROP OFF AND LOAD, PROCEED TO POTCHEFSTROOM FOURWAY STOP, DROP OFF AND LOAD, PROCEED TO SIMUNYE TOWNSHIP, DROP OFF ALONG THE R28 NEXT TO TOWNSHIP GATES 1,2 AND 3, PROCEED INTO NKOM'IYAHLABA JUNCTION AND TURN RIGHT INTO BEKKERSDAL MAIN TAXI RANK, DROP OFF AND LOAD. RETURN BACK THE SAME ROUTE.
- 7.1.1.7. POORTJIE MAIN TAXI RANK (Origin), WESTONARIA MAIN TAXI RANK (DAVIES STREET) (Destination) -GPWRDMPOTA1509(1001FN1000VO10050228)FROM POORTJIE MAIN TAXI RANK, LOAD, TURN LEFT INTO

POORTJIE MAIN STREET, PROCEED TO THUSA SECHABA SECONDARY SCHOOL, TURN RIGHT INTO R28, PROCEED ON R28 TO JACHTFONTEIN, DROP OFF AND LOAD, PROCEED TO ROOISTAD, DROP OFF AND LOAD, PROCEED TO PAPALALA, DROP OFF AND LOAD, PROCEED TO FOCHVILLE JUNCTION, DROP OFF AND LOAD, PROCEED TO BASEL ORE MOTORS, DROP OFF AND LOAD, PROCEED TO HILLSHEAVEN, PROCEED TO JOHANNESBURG AND POTCHEFSTROON FOURWAY STOP, DROP OFF AND LOAD, TURN LEFT INTO NEPTNUS STREET, PROCEED TOWARDS MUNICIPALITY OFFICES, PROCEED TO THE TRAFFIC CIRCLE, JOIN VAN REEBEK STREET, PROCEED TO Y-JUNCTION AND JOIN PRESIDENT STREET, PROCEED TO THE FOURAWY STOP, TURN RIGHT INTO DAVIES STREET, TURN LEFT INTO WESTONARIA MAIN TAXI RANK, DROP OFF AND LOAD.

RETURN BACK THE SAME ROUTE

- 7.1.1.8. POORTJIE MAIN TAXI RANK (Origin), ELSBURG GOLD MINE MAIN TAXI RANK (Destination) -GPWRDMPOTA1508(1001FN1001FW00050230)FROM POORTJIE MAIN TAXI RANK, LOAD, TURN LEFT INTO POORTJIE MAIN STREET, PROCEED TO THUSA SECHABA SECONDARY SCHOOL, TURN RIGHT INTO R28, PROCEED TO JACHTFONTEIN (INFORMAL SETTLEMENT) DROP OFF AND LOAD, PROCEED TO FOCHVILLE JUNCTION, TURN LEFT INTO FOCHTVILLE, DROP OFF AND LOAD, PROCEED TO SPERUPERU (INFORMAL SETTLEMENT) DROP OFF AND LOAD, PROCEED TO FUNANI STORES, DROP OFF AND LOAD, PROCEED ON FOCHVILLE ROAD TO MAKHULU STORES, DROP OFF AND LOAD, TURN RIGHT INTO KLOOF ROAD, PROCEED TO ELSBURG MAIN STREET AND TURN RIGHT, PROCEED TO ELSBURG GOLD MINE MAIN TAXI RANK, DROP OFF AND LOAD. RETURN BACK ON THE SAME ROUTE
- 7.1.1.9. POORTJIE MAIN TAXI RANK (Origin), FOCHVILLE MAIN TAXI RANK (Destination) -GPWRDMPOTA1511(1001FN1001FX10050232)FROM POORTJIE MAIN TAXI RANK, LOAD, TURN LEFT INTO POORTJIE MAIN STREET, PROCEED TO THUSA SECHABA SECONDARY SCHOOL, TURN RIGHT INTO R28, PROCEED TO JACHTFONTEIN (INFORMAL SETTLEMENT), DROP OFF AND LOAD, PROCEED TO FOCHVILLE JUNCTION, PROCEED TO MAKHULU STORES, DROP OFF AND LOAD, TURN LEFT INTO FOCHVILLE, DROP OFF AND LOAD, PROCEED TO ESKOM POWER STATION, DROP AND LOAD, PROCEED AND CROSS PARYS ROAD, PROCEED AND ENTER FOCHVILLE MAIN TAXI RANK, DRO OFF AND LOAD.RETURN BACK THE SAME ROUTE
- 7.1.1.1 POORTJIE MAIN TAXI RANK (Origin), VON BRANDIS STREET TEMPORARY ALLOCATED TAXI RANK (JOHANNESBURG) (Destination) - GPWRDMPOTA1506(1001FN1001FU10050233)FROM POORTJIE MAIN TAXI RANK, TURN LEFT INTO POORTJIE MAIN STREET, PROCEED TO THUSA SECHABA SECONDARY SCHOOL AND TURN RIGHT INTO R28, PROCEED AND TURN RIGHT INTO R558, PROCEED TO LAWDSFONTEIN, DROP OFF AND LOAD, PROCEED TO HILTONIA, DROP OFF AND LOAD, PROCEED TO LAWLEY, DROP OFF, PROCEED TO LAWLEY STATION DROP OFF, PROCEED AND TURN RIGHT INTO R554, PROCEED AND TURN RIGHT INTO TOTAL GARAGE, DROP OFF, PROCEED AND TURN LEFT INTO M10, PROCEED TO LENASIA NEW MALL, SETTLEMENT, DROP OFF, PROCEED TO LENMED CLINIC, DROP OFF, PROCEED AND TURN RIGHT INTO NOP OFF, PROCEED AND TURN LEFT INTO M10, PROCEED TO LENASIA NEW MALL, DROP OFF, PROCEED AND TURN LEFT INTO BOOYSENS ROAD, PROCEED AND PASS ELDORADO PARK, PROCEED AND TURN LEFT INTO BOOYSENS ROAD, PROCEED AND JOIN SAUER STREET, DROP OFF, PROCEED TO ANDERSON STREET, DROP OFF, PROCEED TO HARRISON STREET, DROP OFF, PROCEED TO ANDERSON STREET, DROP OFF, PROCEED TO HARRISON STREET, DROP OFF, PROCEED AND TURN RIGHT INTO BREE STREET, DROP OFF, PROCEED TO HARRISON STREET, DROP OFF, PROCEED AND TURN RIGHT INTO BREE STREET, DROP OFF, PROCEED TO HARRISON STREET, DROP OFF, PROCEED AND TURN RIGHT INTO BREE STREET, PROCEED AND TURN RIGHT INTO VON WIELLIGH STREET, DROP OFF, PROCEED AND TURN RIGHT INTO JEPPE STREET, PROCEED AND TURN LEFT INTO VAN BRANDIS STREET TEMPORARY ALLOCATED TAXI RANK,

RETURN ROUTE:

FORM VON BRANDIS STREET, TURN RIGHT INTO PRICHARDS STREET, PROCEED AND TURN LEFT INTO SIMMONDS STREET, PROCEED AND TURN RIGHT INTO TRAMP STREET, PROCEED INTO M2 SOUTH, PROCEED TO M1 SOUTH, PROCEED AND JOIN N12 TO KIMBERLY, PROCEED AND OFF RAMP INTO M10, TURN LEFT AND PROCEED WITH THE SAME ROUTE BACK TO POORTJIE MAIN TAXI RANK.

- 7.1.1.1 POORTJIE MAIN TAXI RANK (Origin), ZULWINI GOLD MINE MAIN TAXI RANK (Destination) -GPWRDMPOTA1502(1001FN1001FO00050234)FROM POORTJIE MAIN TAXI RANK, LOAD, TURN LEFT INTO POORTJIE MAIN STREET, PROCEED TO THUSA SECHABA SECONDARY SCHOOL, TURN RIGHT INTO R28, PROCEED TO LENASIA JUNCTION, PROCEED TO JACHTFONTEIN, DROP OFF AND LOAD, PROCEED ON R28 TO ROOISTAD (INFORMAL SETTLEMENT) DROP OFF AND LOAD, PROCEED TO PAPALALA (INFORMAL SETTLENT), DROP OFF AND LOAD, PROCEED TO FOCHVILLE JUNCTION, DROP OFF AND LOAD, PROCEED TO BASEL ORE MOTORS, DROP AND LOAD, PROCEED ON R28, TURN RIGHT INTO ZULWINI GOLD MINE MAIN STREET, PROCEED TO TAVLAND, DROP OFF AND LOAD, PROCEED ABOUT AND TURN RIGHT TO ZULWINI GOLD MINE MAIN GATE, PROCEED TO THE ZULWINI GOLD MINE TAXI RANK, DROP OFF AND LOAD.RETURN BACK USING SAME ROUTE
- 7.1.1.1 POORTJIE MAIN TAXI RANK (Origin), KLOOF GOLD MINE MAIN TAXI RANK (Destination) -GPWRDMPOTA1505(1001FN1001FT00050235)FROM POORTJIE MAIN TAXI RANK, LOAD, TURN LEFT INTO POORTJIE MAIN STREET, PROCEED TO THUSA SECHABA SECONDARY SCHOOL, TURN RIGHT INTO R28, PROCEED TO JACHTFONTEIN (INFORMAL SETTLEMENT), DROP OFF AND LOAD, PROCEED TO FOCHVILLE

JUNCTION, TURN LEFT INTO FOCHTVILLE, DROP OFF AND LOAD, PROCEED TO ESKOM POWER STATION, DROP AND LOAD, PROCEED TO GLENHAVEN ROAD JUNCTION, DROP OFF AND LOAD, PROCEED ANDTURN RIGHT INTO KLOOF STREET, DROP OFF AND LOAD, PROCEED AND TURN LEFT INTO LEEUDORN MAIN STREET TAXI RANK, DROP OFF, TURN LEFT AT FOURWAY STOP TO MAMPONDO SHOPPING COMPLEX, DROP OFF AND LOAD, PROCEED TO KLOOF MINE MAIN TAXI RANK, DROP OFF AND LOAD. RETURN USING THE SAME ROUTE.

 1) AOGPGP0199068	2) RS TSHEGANG 5410025683083	 PORTION 33, FARM STEENKOPIES, MAGALIESBURG, 1791 Magaliesburg Rural Taxi Association
 not available 	New OL	5) 1 x 14 (Seating)
6)		Gazette Number: WR30 (18 Apr 2012)
7.1.) Proposed List o	fRoutes	
7.1.1.) Minibus taxi-t	ype service	
GPWRDM(N INTO FIRST PROCEED S AVENUE, TU STATION S	/ARUTA)1303(1000C01001G110154503)FI STREET, TURN RIGHT INTO R509, PROC STRAIGHT TO BRAANDVLEI, PROCEED S	NTEIN STATION MAIN TAXI RANK (Destination) - ROM MAGALIESBURG MAIN TAXI RANK, LOAD, TURN LEFT CEED INTO R24, TURN RIGHT INTO ORIENT RAIL ROAD, STRAIGHT TO BOTHA STREET, TURN LEFT INTO LAZAR RIGHT INTO SUTHERLAND STREET, TURN LEFT INTO AIN TAXI RANK, DROP OFF AND LOAD.
GPWRDM(N SCHOEMAN INTO R509, PROCEED ONLY, PRO TURN RIGH	MARUTA)1304(1001GK1000ČF00154505)F NAND RELEBOGILE STREETS, LOAD, PR PROCEED TO MAGALIESBURG MAIN TA TO R24, PROCEED TO ORIENT HILLS DR CEED TO WATERVAL DROP OFF ONLY, I T INTO KRUGERSDORP MAIN TAXI RAN	SDORP MAIN TAXI RANK (LUIPAARD STREET) (Destination) - ROM MAGALIESBURG TOWNSHIP FOURWAY STOP ON COCEED STRAIGHT INTO SCHOEMAN STREET, TURN LEFT XI RANK DROP OFF AND LOAD, PROCEED BACK INTO R509, OP OFF AND LOAD, PROCEED TO TARALTON DROP OFF PROCEED AND TURN RIGHT INTO LUIPAARD STREET AND K ON LUIPAARD STREET, DROP OFF AND LOAD. RG FOURWAY STOP ON SCHOEMAN AND RELEBOGILE

1) AOGPGP0199070 2) FE DHLADHLA 5512215233080	 PORTION 33, FARM STEENKOPPIES, MAGALIESBURG, 1791 Magaliesburg Rural Taxi Association
4) not available New OL	5) 1 x 14 (Seating)
6)	Gazette Number: WR30 (18 Apr 2012)

7.1.) Proposed List of Routes

7.1.1.) Minibus taxi-type service

- 7.1.1.1. MAGALIES MAIN TAXI RANK (R24) (Origin), RANDFONTEIN STATION MAIN TAXI RANK (Destination) -GPWRDM(MARUTA)1303(1000C01001G110154503)FROM MAGALIESBURG MAIN TAXI RANK, LOAD, TURN LEFT INTO FIRST STREET, TURN RIGHT INTO R509, PROCEED INTO R24, TURN RIGHT INTO ORIENT RAIL ROAD, PROCEED STRAIGHT TO BRAANDVLEI, PROCEED STRAIGHT TO BOTHA STREET, TURN LEFT INTO LAZAR AVENUE, TURN RIGHT INTO STEP STREET, TURN RIGHT INTO SUTHERLAND STREET, TURN LEFT INTO STATION STREET INTO RANDFONTEIN STATION MAIN TAXI RANK, DROP OFF AND LOAD. RETURN BACK ON SAME ROUTE
- 7.1.1.2. MAGALIESBURG MAIN TAXI RANK (Origin), KRUGERSDORP MAIN TAXI RANK (LUIPAARD STREET) (Destination) -GPWRDM(MARUTA)1304(1001GK1000CF00154505)FROM MAGALIESBURG TOWNSHIP FOURWAY STOP ON SCHOEMAN AND RELEBOGILE STREETS, LOAD, PROCEED STRAIGHT INTO SCHOEMAN STREET, TURN LEFT INTO R509, PROCEED TO MAGALIESBURG MAIN TAXI RANK DROP OFF AND LOAD, PROCEED BACK INTO R509, PROCEED TO R24, PROCEED TO ORIENT HILLS DROP OFF AND LOAD, PROCEED TO TARALTON DROP OFF ONLY, PROCEED TO WATERVAL DROP OFF ONLY, PROCEED AND TURN RIGHT INTO LUIPAARD STREET AND TURN RIGHT INTO KRUGERSDORP MAIN TAXI RANK ON LUIPAARD STREET, DROP OFF AND LOAD, RETURN BACK ON SAME ROUTE TO MAGALIESBURG FOURWAY STOP ON SCHOEMAN AND RELEBOGILE STREET

- 1) AOGPGP0110672 2) H.J INGUANE 7108275385189
- 1 4) not available New OL

- 3) 16807 EXTENSION 12, KAGISO, KRUGERSDORP, 1754 Lusaka United Taxi Association
 5) 1 x 14 (Seating)
- Gazette Number: WR30 (18 Apr 2012)

- 6)
- 7.1.) Proposed List of Routes
- 7.1.1.) Minibus taxi-type service
- 7.1.1.1. SWANNEVILLE MAIN TAXI RANK (LUSAKA) (Origin), LUIPAARDSVLEI STATION MAIN TAXI RANK (Destination) -GPWRDMLUTA1205(1001HF1000CV00050486)FROM SWANNEVILLE (LUSAKA) MAIN TAXI RANK, LOAD, TURN RIGHT INTO SAN PIPER ROAD, PROCEED INTO KAGISO AVENUE, PROCEED AND PASS KAGISO EXTENSION 12, TURN RIGHT INTO GEBA STREET, PROCEED TO CHAMDOR AND TURN RIGHT INTO FRANSEN STREET, TURN RIGHT INTO MACLEAN STREET, TURN LEFT INTO ADCOCK ROAD, TURN LEFT INTO BARRAT ROAD, TURN LEFT AGAIN INTO LUIPARRDSVLEI STATION MAIN TAXI RANK, DROP OFF AND LOAD.RETURN ROUTE: SAME ROUTE BACK TO SWANNEVILLE (LUSAKA) MAIN TAXI RANK
- 7.1.1.2. SWANNEVILLE MAIN TAXI RANK (LUSAKA) (Origin), LERATONG HOSPITAL MAIN TAXI RANK (Destination) -GPWRDMLUTA1203(1001HF1001FB00050487)FROM SWANNEVILLE (LUSAKA) MAIN TAXI RANK, LOAD, TURN RIGHT INTO SAN PIPER STREET, PROCEED TO KAGISO EXT 12, DROP OFF, TURN RIGHT INTO GEBA STREET, PROCEED AND TURN RIGHT INTO MAIN REEF ROAD, TURN LEFT INTO ADCOCK ROAD AND TURN LEFT INTO LERATONG HOSPITAL MAIN TAXI RANK, DROP OFF AND LOAD AND BACK THE SAME ROUTE TO SWANNEVILLE (LUSAKA) MAIN TAXI RANK. ON RETURN TRIP THE DROP POINTS ARE PICK UP POINTS.
- 7.1.1.3. SWANNEVILLE MAIN TAXI RANK (LUSAKA) (Origin), KRUGERSDORP MAIN TAXI RANK (Pretoria Street) (Destination) - GPWRDMLUTA1201(1001HF1000CD00050510)FROM SWANNEVILLE(LUSAKA) MAIN TAXI RANK, LOAD, TURN RIGHT INTO SAN PIPER ROAD, PROCEED INTO KAGISO AVENUE, PROCEED AND PASS KAGISO EXT12, EXT14, AND EXT 9, TURN LEFT INTO OLD RANDFONTEIN ROAD, PASS KAGISO EXTENSION 6, TURN RIGHT INTO K13, PASS KAGISO EXTENSION 8, PROCEED TO PERDEKRAAL ROAD, TURN LEFT INTO COMMISSIONER STREET, DROP OFF AT BUS STOP OPPOSITE FIRE STATION IN KRUGERDORP, PROCEED INTO COMMISSIONER STREET, DROP OFF AT ACKERMANS STORE DROP OFF POINT, PROCEED INTO COMMISSIONER STREET, TURN RIGHT INTO FOUNTAIN STREET, DROP OFF AT DROP OFF POINT NEXT TO TRAFFIC DEPARTMENT, PROCEED INTO FOUNTAIN STREET, TURN RIGHT INTO PRETORIA STREET INTO KRUGERSDORP PRETORIA STREET MAIN TAXI RANK, DROP OFF; PROCEED INTO PRETORIA STREET, TURN LEFT INTO MARKET STREET, TURN LEFT INTO R28, TURN LEFT INTO KEYWEST SHOPPING MALL, DROP OFF.

RETURN TRIP TO THE KRUGERSDORP PRETORIA STREET MAIN TAXI RANK FROM KEY-WEST MALL TURN RIGHT INTO R28, TURN RIGHT INTO MARKET STREET, TURN RIGHT INTO PRETORIA STREET INTO KRUGERSDORP PRETORIA STREET MAIN TAXI RANK

RETURN TRIP TO SWANNEVILLE LUSAKA MAIN TAXI RANK: LOAD, TURN LEFT INTO PRETORIA STREET, PROCEED INTO FOUNTAIN STREET, TURN LEFT INTO COMMISSIONER STREET, TURN RIGHT INTO PERDEKRAAL STREET, PROCEED INTO K13, PASS KAGISO EXTENSION 8, TURN LEFT INTO OLD RANDFONTEIN ROAD, TURN RIGHT INTO KAGISO AVENUE, DROP OFF AT EXTENSION 9, 14, 12; PROCEED AND TURN LEFT INTO SAN PIPER STREET, TURN LEFT INTO SWANNEVILLE (LUSAKA) MAIN TAXI RANK.

- 7.1.1.4. SWANNEVILLE MAIN TAXI RANK (LUSAKA) (Origin), CHAMDOR TEMPORARY ALLOCATED TAXI RANK (@ JACKOB STREET) (Destination) - GPWRDMLUTA1202(1001HF1001HG00050509)FROM SWANNEVILLE MAIN TAXI RANK, LOAD TURN RIGHT INTO SAN PIPER STREET, PROCEED TO KAGISO EXT 12, DROP OFF, TURN RIGHT INTO GEBA STREET, PROCEED TO KAGISO EXTENSION 6, DROP OFF, PROCEED TO KAGISO EAST PARK, DROP OFF, PROCEED TO KAGISO TSAKANI, DROP OFF, TURN LEFT INTO JACOB STREET, TURN RIGHT INTO CHAMDOR (TEMPORARY ALLOCATED TAXI RANK) AT JACOB STREET, DROP OFF AND LOAD.BACK THE SAME ROUTE TO SWANNEVILLE MAIN TAXI RANK
- 7.1.1.5. SWANNEVILLE MAIN TAXI RANK (LUSAKA) (Origin), KAGISO MAIN TAXI RANK (SONOP GARAGE) (Destination) -GPWRDMLUTA1204(1001HF1001F900050511)FROM SWANNEVILLE(LUSAKA) MAIN TAXI RANK, LOAD, TURN RIGHT INTO SAN PIPER ROAD, PROCEED INTO KAGISO AVENUE, PROCEED AND PASS KAGISO EXTENSION 12, EXTENSION 14 AND EXTENSION 9, PROCEED INTO KAGISO AVENUE, PROCEED AND TURN AROUND AT NEW SHOP SUPERMARKET, PROCEED TO KAGISO AVENUE, TURN LEFT INTO KAGISO (SONOP GARAGE) MAIN TAXI RANK, DROP OFF AND LOAD. RETURN ROUTE AS FOLLOWS:

TURN RIGHT INTO KAGISO AVENUE, PROCEED TO EXTENSION 9,14,12; PROCEED TO SAN PIPER STREET, TURN LEFT INTO SWANNEVILLE (LUSAKA) MAIN TAXI RANK

ON RETURN TRIPS THEY PICK UP PASSENGERS FROM KAGISO MALL AND BEYOND.

7.1.1.6. SWANNEVILLE MAIN TAXI RANK (LUSAKA) (Origin), WESTGATE COMPLEX MAIN TAXI RANK (Destination) -GPWRDMLUTA1206(1001HF1001HH00050513)FROM SWANNEVILLE (LUSAKA) MAIN TAXI RANK, LOAD, TURN RIGHT INTO SAN PIPER ROAD, PROCEED INTO KAGISO AVENUE, PROCEED AND PASS KAGISO EXTENSION 12, TURN RIGHT INTO GEBA STREET, TURN RIGHT TO MAIN REEF ROAD, TURN LEFT INTO ADCOCK STREET, PROCEED TO CHAMDOR, TURN RIGHT INTO MAIN ROAD, PROCEED TO WITPOORTJIE, OFFLOAD; PROCEED INTO MAIN ROAD TO HORIZON STATION, OFFLOAD; PROCEED ON MAIN ROAD, PROCEED TO WILGESPRUIT DRIVE, DROP OFF, PROCEED TO BONNE-DOONE DRIVE, DROP OFF AND PROCEED INTO WESTGATE SHOPPING COMPLEX MAIN TAXI RANK, DROP OFF AND LOAD RETURN ROUTE: SAME ROUTE BACK TO SWANNEVILLE (LUSAKA) MAIN TAXI RANK

1) AOGPGP0110672 2) AJ INGUANE 7302135654088

New OL

4

not available

6)

3) 16807 KARRIEBER STREET, KAGISO EXT 12, MOGALE CITY, 1754 Lusaka United Taxi Association
5) 1 x 14 (Seating)
Gazette Number: WR30 (18 Apr 2012)

7.1.) Proposed List of Routes

7.1.1.) Minibus taxi-type service

7.1.1.1. SWANNEVILLE MAIN TAXI RANK (LUSAKA) (Origin), KAGISO MAIN TAXI RANK (SONOP GARAGE) (Destination) -GPWRDMLUTA1204(1001HF1001F900050511)FROM SWANNEVILLE(LUSAKA) MAIN TAXI RANK, LOAD, TURN RIGHT INTO SAN PIPER ROAD, PROCEED INTO KAGISO AVENUE, PROCEED AND PASS KAGISO EXTENSION 12, EXTENSION 14 AND EXTENSION 9, PROCEED INTO KAGISO AVENUE, PROCEED AND TURN AROUND AT NEW SHOP SUPERMARKET, PROCEED TO KAGISO AVENUE, TURN LEFT INTO KAGISO (SONOP GARAGE) MAIN TAXI RANK, DROP OFF AND LOAD. RETURN ROUTE AS FOLLOWS:

TURN RIGHT INTO KAGISO AVENUE, PROCEED TO EXTENSION 9,14,12; PROCEED TO SAN PIPER STREET, TURN LEFT INTO SWANNEVILLE (LUSAKA) MAIN TAXI RANK

ON RETURN TRIPS THEY PICK UP PASSENGERS FROM KAGISO MALL AND BEYOND.

- 7.1.1.2. SWANNEVILLE MAIN TAXI RANK (LUSAKA) (Origin), WESTGATE COMPLEX MAIN TAXI RANK (Destination) -GPWRDMLUTA1206(1001HF1001HH00050513)FROM SWANNEVILLE (LUSAKA) MAIN TAXI RANK, LOAD, TURN RIGHT INTO SAN PIPER ROAD, PROCEED INTO KAGISO AVENUE, PROCEED AND PASS KAGISO EXTENSION 12, TURN RIGHT INTO GEBA STREET, TURN RIGHT TO MAIN REEF ROAD, TURN LEFT INTO ADCOCK STREET, PROCEED TO CHAMDOR, TURN RIGHT INTO MAIN ROAD, PROCEED TO WITPORTJIE, OFFLOAD; PROCEED INTO MAIN ROAD TO HORIZON STATION, OFFLOAD; PROCEED ON MAIN ROAD, PROCEED TO WILGESPRUIT DRIVE, DROP OFF, PROCEED TO BONNE-DOONE DRIVE, DROP OFF AND PROCEED INTO WESTGATE SHOPPING COMPLEX MAIN TAXI RANK, DROP OFF AND LOAD RETURN ROUTE: SAME ROUTE BACK TO SWANNEVILLE (LUSAKA) MAIN TAXI RANK
- 7.1.1.3. SWANNEVILLE MAIN TAXI RANK (LUSAKA) (Origin), CHAMDOR TEMPORARY ALLOCATED TAXI RANK (@ JACKOB STREET) (Destination) - GPWRDMLUTA1202(1001HF1001HG00050509)FROM SWANNEVILLE MAIN TAXI RANK, LOAD TURN RIGHT INTO SAN PIPER STREET, PROCEED TO KAGISO EXT 12, DROP OFF, TURN RIGHT INTO GEBA STREET, PROCEED TO KAGISO EXTENSION 6, DROP OFF, PROCEED TO KAGISO EAST PARK, DROP OFF, PROCEED TO KAGISO TSAKANI, DROP OFF, TURN LEFT INTO JACOB STREET, TURN RIGHT INTO CHAMDOR (TEMPORARY ALLOCATED TAXI RANK) AT JACOB STREET, DROP OFF AND LOAD.BACK THE SAME ROUTE TO SWANNEVILLE MAIN TAXI RANK
- 7.1.1.4. SWANNEVILLE MAIN TAXI RANK (LUSAKA) (Origin), KRUGERSDORP MAIN TAXI RANK (Pretoria Street) (Destination) - GPWRDMLUTA1201(1001HF1000CD00050510)FROM SWANNEVILLE(LUSAKA) MAIN TAXI RANK, LOAD, TURN RIGHT INTO SAN PIPER ROAD, PROCEED INTO KAGISO AVENUE, PROCEED AND PASS KAGISO EXT12, EXT14, AND EXT 9, TURN LEFT INTO OLD RANDFONTEIN ROAD, PASS KAGISO EXTENSION 6, TURN RIGHT INTO K13, PASS KAGISO EXTENSION 8, PROCEED TO PERDEKRAAL ROAD, TURN LEFT INTO COMMISSIONER STREET, DROP OFF AT BUS STOP OPPOSITE FIRE STATION IN KRUGERDORP, PROCEED INTO COMMISSIONER STREET, DROP OFF AT ACKERMANS STORE DROP OFF POINT, PROCEED INTO COMMISSIONER STREET, TURN RIGHT INTO FOUNTAIN STREET, DROP OFF AT DROP OFF POINT NEXT TO TRAFFIC DEPARTMENT, PROCEED INTO FOUNTAIN STREET, TURN RIGHT INTO PRETORIA STREET INTO KRUGERSDORP PRETORIA STREET MAIN TAXI RANK, DROP OFF; PROCEED INTO PRETORIA STREET, TURN LEFT INTO MARKET STREET, TURN LEFT INTO R28, TURN LEFT INTO KEYWEST SHOPPING MALL, DROP OFF.

RETURN TRIP TO THE KRUGERSDORP PRETORIA STREET MAIN TAXI RANK FROM KEY-WEST MALL TURN RIGHT INTO R28, TURN RIGHT INTO MARKET STREET, TURN RIGHT INTO PRETORIA STREET INTO KRUGERSDORP PRETORIA STREET MAIN TAXI RANK

RETURN TRIP TO SWANNEVILLE LUSAKA MAIN TAXI RANK: LOAD, TURN LEFT INTO PRETORIA STREET, PROCEED INTO FOUNTAIN STREET, TURN LEFT INTO COMMISSIONER STREET, TURN RIGHT INTO PERDEKRAAL STREET, PROCEED INTO K13, PASS KAGISO EXTENSION 8, TURN LEFT INTO OLD RANDFONTEIN ROAD, TURN RIGHT INTO KAGISO AVENUE, DROP OFF AT EXTENSION 9, 14, 12; PROCEED AND TURN LEFT INTO SAN PIPER STREET, TURN LEFT INTO SWANNEVILLE (LUSAKA) MAIN TAXI RANK.

- 7.1.1.5. SWANNEVILLE MAIN TAXI RANK (LUSAKA) (Origin), LUIPAARDSVLEI STATION MAIN TAXI RANK (Destination) -GPWRDMLUTA1205(1001HF1000CV00050486)FROM SWANNEVILLE (LUSAKA) MAIN TAXI RANK, LOAD, TURN RIGHT INTO SAN PIPER ROAD, PROCEED INTO KAGISO AVENUE, PROCEED AND PASS KAGISO EXTENSION 12, TURN RIGHT INTO GEBA STREET, PROCEED TO CHAMDOR AND TURN RIGHT INTO FRANSEN STREET, TURN RIGHT INTO MACLEAN STREET, TURN LEFT INTO ADCOCK ROAD, TURN LEFT INTO BARRAT ROAD, TURN LEFT AGAIN INTO LUIPARRDSVLEI STATION MAIN TAXI RANK, DROP OFF AND LOAD.RETURN ROUTE: SAME ROUTE BACK TO SWANNEVILLE (LUSAKA) MAIN TAXI RANK
- 7.1.1.6. SWANNEVILLE MAIN TAXI RANK (LUSAKA) (Origin), LERATONG HOSPITAL MAIN TAXI RANK (Destination) -GPWRDMLUTA1203(1001HF1001FB00050487)FROM SWANNEVILLE (LUSAKA) MAIN TAXI RANK, LOAD, TURN RIGHT INTO SAN PIPER STREET, PROCEED TO KAGISO EXT 12, DROP OFF, TURN RIGHT INTO GEBA STREET, PROCEED AND TURN RIGHT INTO MAIN REEF ROAD, TURN LEFT INTO ADCOCK ROAD AND TURN LEFT INTO LERATONG HOSPITAL MAIN TAXI RANK, DROP OFF AND LOAD AND BACK THE SAME ROUTE TO SWANNEVILLE (LUSAKA) MAIN TAXI RANK. ON RETURN TRIP THE DROP POINTS ARE PICK UP POINTS.

5) 1 x 13 (Seating)

Gazette Number:

WR30 (18 Apr 2012)

1) AOGPGP0110677 2) EH TSHEHLA 6405075813084	3) 1568 NINETEENGIRLS STREET, SWANEVILLE,
2	KRUDERSDORP, 1739 Lusaka United Taxi Association

4) not available New OL

- 6)
- 7.1.) Proposed List of Routes
- 7.1.1.) Minibus taxi-type service
- 7.1.1.1. SWANNEVILLE MAIN TAXI RANK (LUSAKA) (Origin), LUIPAARDSVLEI STATION MAIN TAXI RANK (Destination) -GPWRDMLUTA1205(1001HF1000CV00050486)FROM SWANNEVILLE (LUSAKA) MAIN TAXI RANK, LOAD, TURN RIGHT INTO SAN PIPER ROAD, PROCEED INTO KAGISO AVENUE, PROCEED AND PASS KAGISO EXTENSION 12, TURN RIGHT INTO GEBA STREET, PROCEED TO CHAMDOR AND TURN RIGHT INTO FRANSEN STREET, TURN RIGHT INTO MACLEAN STREET, TURN LEFT INTO ADCOCK ROAD, TURN LEFT INTO BARRAT ROAD, TURN LEFT AGAIN INTO LUIPARRDSVLEI STATION MAIN TAXI RANK, DROP OFF AND LOAD.RETURN ROUTE: SAME ROUTE BACK TO SWANNEVILLE (LUSAKA) MAIN TAXI RANK
- 7.1.1.2. SWANNEVILLE MAIN TAXI RANK (LUSAKA) (Origin), LERATONG HOSPITAL MAIN TAXI RANK (Destination) -GPWRDMLUTA1203(1001HF1001FB00050487)FROM SWANNEVILLE (LUSAKA) MAIN TAXI RANK, LOAD, TURN RIGHT INTO SAN PIPER STREET, PROCEED TO KAGISO EXT 12, DROP OFF, TURN RIGHT INTO GEBA STREET, PROCEED AND TURN RIGHT INTO MAIN REEF ROAD, TURN LEFT INTO ADCOCK ROAD AND TURN LEFT INTO LERATONG HOSPITAL MAIN TAXI RANK, DROP OFF AND LOAD AND BACK THE SAME ROUTE TO SWANNEVILLE (LUSAKA) MAIN TAXI RANK. ON RETURN TRIP THE DROP POINTS ARE PICK UP POINTS.
- 7.1.1.3. SWANNEVILLE MAIN TAXI RANK (LUSAKA) (Origin), CHAMDOR TEMPORARY ALLOCATED TAXI RANK (@ JACKOB STREET) (Destination) - GPWRDMLUTA1202(1001HF1001HG00050509)FROM SWANNEVILLE MAIN TAXI RANK, LOAD TURN RIGHT INTO SAN PIPER STREET, PROCEED TO KAGISO EXT 12, DROP OFF, TURN RIGHT INTO GEBA STREET, PROCEED TO KAGISO EXTENSION 6, DROP OFF, PROCEED TO KAGISO EAST PARK, DROP OFF, PROCEED TO KAGISO TSAKANI, DROP OFF, TURN LEFT INTO JACOB STREET, TURN RIGHT INTO CHAMDOR (TEMPORARY ALLOCATED TAXI RANK) AT JACOB STREET, DROP OFF AND LOAD.BACK THE SAME ROUTE TO SWANNEVILLE MAIN TAXI RANK
- 7.1.1.4. SWANNEVILLE MAIN TAXI RANK (LUSAKA) (Origin), KAGISO MAIN TAXI RANK (SONOP GARAGE) (Destination) -GPWRDMLUTA1204(1001HF1001F900050511)FROM SWANNEVILLE(LUSAKA) MAIN TAXI RANK, LOAD, TURN RIGHT INTO SAN PIPER ROAD, PROCEED INTO KAGISO AVENUE, PROCEED AND PASS KAGISO EXTENSION 12, EXTENSION 14 AND EXTENSION 9, PROCEED INTO KAGISO AVENUE, PROCEED AND TURN AROUND AT NEW SHOP SUPERMARKET, PROCEED TO KAGISO AVENUE, TURN LEFT INTO KAGISO (SONOP GARAGE) MAIN TAXI RANK, DROP OFF AND LOAD. RETURN ROUTE AS FOLLOWS:

TURN RIGHT INTO KAGISO AVENUE, PROCEED TO EXTENSION 9,14,12; PROCEED TO SAN PIPER STREET, TURN LEFT INTO SWANNEVILLE (LUSAKA) MAIN TAXI RANK

ON RETURN TRIPS THEY PICK UP PASSENGERS FROM KAGISO MALL AND BEYOND.

7.1.1.5. SWANNEVILLE MAIN TAXI RANK (LUSAKA) (Origin), KRUGERSDORP MAIN TAXI RANK (Pretoria Street) (Destination) - GPWRDMLUTA1201(1001HF1000CD00050510)FROM SWANNEVILLE(LUSAKA) MAIN TAXI RANK, LOAD, TURN RIGHT INTO SAN PIPER ROAD, PROCEED INTO KAGISO AVENUE, PROCEED AND PASS KAGISO EXT12, EXT14, AND EXT 9, TURN LEFT INTO OLD RANDFONTEIN ROAD, PASS KAGISO EXTENSION 6, TURN RIGHT INTO K13, PASS KAGISO EXTENSION 8, PROCEED TO PERDEKRAAL ROAD, TURN LEFT INTO COMMISSIONER STREET, DROP OFF AT BUS STOP OPPOSITE FIRE STATION IN KRUGERDORP, PROCEED INTO COMMISSIONER STREET, DROP OFF AT ACKERMANS STORE DROP OFF POINT, PROCEED INTO COMMISSIONER STREET, TURN RIGHT INTO FOUNTAIN STREET, DROP OFF AT DROP OFF POINT NEXT TO TRAFFIC DEPARTMENT, PROCEED INTO FOUNTAIN STREET, TURN RIGHT INTO PRETORIA STREET INTO KRUGERSDORP PRETORIA STREET MAIN TAXI RANK, DROP OFF; PROCEED INTO PRETORIA STREET, TURN LEFT INTO MARKET STREET, TURN LEFT INTO R28, TURN LEFT INTO KEYWEST SHOPPING MALL, DROP OFF.

RETURN TRIP TO THE KRUGERSDORP PRETORIA STREET MAIN TAXI RANK FROM KEY-WEST MALL TURN RIGHT INTO R28, TURN RIGHT INTO MARKET STREET, TURN RIGHT INTO PRETORIA STREET INTO KRUGERSDORP PRETORIA STREET MAIN TAXI RANK

RETURN TRIP TO SWANNEVILLE LUSAKA MAIN TAXI RANK: LOAD, TURN LEFT INTO PRETORIA STREET, PROCEED INTO FOUNTAIN STREET, TURN LEFT INTO COMMISSIONER STREET, TURN RIGHT INTO PERDEKRAAL STREET, PROCEED INTO K13, PASS KAGISO EXTENSION 8, TURN LEFT INTO OLD RANDFONTEIN ROAD, TURN RIGHT INTO KAGISO AVENUE, DROP OFF AT EXTENSION 9, 14, 12; PROCEED AND TURN LEFT INTO SAN PIPER STREET, TURN LEFT INTO SWANNEVILLE (LUSAKA) MAIN TAXI RANK.

7.1.1.6. SWANNEVILLE MAIN TAXI RANK (LUSAKA) (Origin), WESTGATE COMPLEX MAIN TAXI RANK (Destination) -GPWRDMLUTA1206(1001HF1001HH00050513)FROM SWANNEVILLE (LUSAKA) MAIN TAXI RANK, LOAD, TURN RIGHT INTO SAN PIPER ROAD, PROCEED INTO KAGISO AVENUE, PROCEED AND PASS KAGISO EXTENSION 12, TURN RIGHT INTO GEBA STREET, TURN RIGHT TO MAIN REEF ROAD, TURN LEFT INTO ADCOCK STREET, PROCEED TO CHAMDOR, TURN RIGHT INTO MAIN ROAD, PROCEED TO WITPOORTJIE, OFFLOAD; PROCEED INTO MAIN ROAD TO HORIZON STATION, OFFLOAD; PROCEED ON MAIN ROAD, PROCEED TO WILGESPRUIT DRIVE, DROP OFF, PROCEED TO BONNE-DOONE DRIVE, DROP OFF AND PROCEED INTO WESTGATE SHOPPING COMPLEX MAIN TAXI RANK, DROP OFF AND LOAD RETURN ROUTE: SAME ROUTE BACK TO SWANNEVILLE (LUSAKA) MAIN TAXI RANK

1) AOGPGP0110769 2) Isaac Sithole 7710165	, , , , , , , , , , , , , , , , , , , ,
3	United Taxi Association
4) not available New OL	5) 1 x 13 (Seating)
6)	Gazette Number: WR30 (18 Apr 2012)

- 7.1.) Proposed List of Routes
- 7.1.1.) Minibus taxi-type service
- 7.1.1.1. SWANNEVILLE MAIN TAXI RANK (LUSAKA) (Origin), WESTGATE COMPLEX MAIN TAXI RANK (Destination) -GPWRDMLUTA1206(1001HF1001HH00050513)FROM SWANNEVILLE (LUSAKA) MAIN TAXI RANK, LOAD, TURN RIGHT INTO SAN PIPER ROAD, PROCEED INTO KAGISO AVENUE, PROCEED AND PASS KAGISO EXTENSION 12, TURN RIGHT INTO GEBA STREET, TURN RIGHT TO MAIN REEF ROAD, TURN LEFT INTO ADCOCK STREET, PROCEED TO CHAMDOR, TURN RIGHT INTO MAIN ROAD, PROCEED TO WITPOORTJIE, OFFLOAD; PROCEED INTO MAIN ROAD TO HORIZON STATION, OFFLOAD; PROCEED ON MAIN ROAD, PROCEED TO WILGESPRUIT DRIVE, DROP OFF, PROCEED TO BONNE-DOONE DRIVE, DROP OFF AND PROCEED INTO WESTGATE SHOPPING COMPLEX MAIN TAXI RANK, DROP OFF AND LOAD RETURN ROUTE; SAME ROUTE BACK TO SWANNEVILLE (LUSAKA) MAIN TAXI RANK
- 7.1.1.2. SWANNEVILLE MAIN TAXI RANK (LUSAKA) (Origin), KRUGERSDORP MAIN TAXI RANK (Pretoria Street) (Destination) - GPWRDMLUTA1201(1001HF1000CD00050510)FROM SWANNEVILLE(LUSAKA) MAIN TAXI RANK, LOAD, TURN RIGHT INTO SAN PIPER ROAD, PROCEED INTO KAGISO AVENUE, PROCEED AND PASS KAGISO EXT12, EXT14, AND EXT 9, TURN LEFT INTO OLD RANDFONTEIN ROAD, PASS KAGISO EXTENSION 6, TURN RIGHT INTO K13, PASS KAGISO EXTENSION 8, PROCEED TO PERDEKRAAL ROAD, TURN LEFT INTO COMMISSIONER STREET, DROP OFF AT BUS STOP OPPOSITE FIRE STATION IN KRUGERDORP, PROCEED INTO COMMISSIONER STREET, DROP OFF AT ACKERMANS STORE DROP OFF POINT, PROCEED INTO COMMISSIONER STREET, TURN RIGHT INTO FOUNTAIN STREET, DROP OFF AT DROP OFF POINT NEXT TO TRAFFIC DEPARTMENT, PROCEED INTO FOUNTAIN STREET, TURN RIGHT INTO PRETORIA STREET INTO KRUGERSDORP PRETORIA STREET MAIN TAXI RANK, DROP OFF; PROCEED INTO PRETORIA STREET, TURN LEFT INTO MARKET STREET, TURN LEFT INTO R28, TURN LEFT INTO KEYWEST SHOPPING MALL, DROP OFF.

RETURN TRIP TO THE KRUGERSDORP PRETORIA STREET MAIN TAXI RANK FROM KEY-WEST MALL TURN RIGHT INTO R28, TURN RIGHT INTO MARKET STREET, TURN RIGHT INTO PRETORIA STREET INTO KRUGERSDORP PRETORIA STREET MAIN TAXI RANK

RETURN TRIP TO SWANNEVILLE LUSAKA MAIN TAXI RANK: LOAD, TURN LEFT INTO PRETORIA STREET, PROCEED INTO FOUNTAIN STREET, TURN LEFT INTO COMMISSIONER STREET, TURN RIGHT INTO PERDEKRAAL STREET, PROCEED INTO K13, PASS KAGISO EXTENSION 8, TURN LEFT INTO OLD RANDFONTEIN ROAD, TURN RIGHT INTO KAGISO AVENUE, DROP OFF AT EXTENSION 9, 14, 12; PROCEED AND TURN LEFT INTO SAN PIPER STREET, TURN LEFT INTO SWANNEVILLE (LUSAKA) MAIN TAXI RANK. 7.1.1.3. SWANNEVILLE MAIN TAXI RANK (LUSAKA) (Origin), KAGISO MAIN TAXI RANK (SONOP GARAGE) (Destination) -GPWRDMLUTA1204(1001HF1001F900050511)FROM SWANNEVILLE(LUSAKA) MAIN TAXI RANK, LOAD, TURN RIGHT INTO SAN PIPER ROAD, PROCEED INTO KAGISO AVENUE, PROCEED AND PASS KAGISO EXTENSION 12, EXTENSION 14 AND EXTENSION 9, PROCEED INTO KAGISO AVENUE, PROCEED AND TURN AROUND AT NEW SHOP SUPERMARKET, PROCEED TO KAGISO AVENUE, TURN LEFT INTO KAGISO (SONOP GARAGE) MAIN TAXI RANK, DROP OFF AND LOAD. RETURN ROUTE AS FOLLOWS:

TURN RIGHT INTO KAGISO AVENUE, PROCEED TO EXTENSION 9,14,12; PROCEED TO SAN PIPER STREET, TURN LEFT INTO SWANNEVILLE (LUSAKA) MAIN TAXI RANK

ON RETURN TRIPS THEY PICK UP PASSENGERS FROM KAGISO MALL AND BEYOND.

- 7.1.1.4. SWANNEVILLE MAIN TAXI RANK (LUSAKA) (Origin), LERATONG HOSPITAL MAIN TAXI RANK (Destination) -GPWRDMLUTA1203(1001HF1001FB00050487)FROM SWANNEVILLE (LUSAKA) MAIN TAXI RANK, LOAD, TURN RIGHT INTO SAN PIPER STREET, PROCEED TO KAGISO EXT 12, DROP OFF, TURN RIGHT INTO GEBA STREET, PROCEED AND TURN RIGHT INTO MAIN REEF ROAD, TURN LEFT INTO ADCOCK ROAD AND TURN LEFT INTO LERATONG HOSPITAL MAIN TAXI RANK, DROP OFF AND LOAD AND BACK THE SAME ROUTE TO SWANNEVILLE (LUSAKA) MAIN TAXI RANK. ON RETURN TRIP THE DROP POINTS ARE PICK UP POINTS.
- 7.1.1.5. SWANNEVILLE MAIN TAXI RANK (LUSAKA) (Origin), CHAMDOR TEMPORARY ALLOCATED TAXI RANK (@ JACKOB STREET) (Destination) - GPWRDMLUTA1202(1001HF1001HG00050509)FROM SWANNEVILLE MAIN TAXI RANK, LOAD TURN RIGHT INTO SAN PIPER STREET, PROCEED TO KAGISO EXT 12, DROP OFF, TURN RIGHT INTO GEBA STREET, PROCEED TO KAGISO EXTENSION 6, DROP OFF, PROCEED TO KAGISO EAST PARK, DROP OFF, PROCEED TO KAGISO TSAKANI, DROP OFF, TURN LEFT INTO JACOB STREET, TURN RIGHT INTO CHAMDOR (TEMPORARY ALLOCATED TAXI RANK) AT JACOB STREET, DROP OFF AND LOAD.BACK THE SAME ROUTE TO SWANNEVILLE MAIN TAXI RANK
- 7.1.1.6. SWANNEVILLE MAIN TAXI RANK (LUSAKA) (Origin), LUIPAARDSVLEI STATION MAIN TAXI RANK (Destination) -GPWRDMLUTA1205(1001HF1000CV00050486)FROM SWANNEVILLE (LUSAKA) MAIN TAXI RANK, LOAD, TURN RIGHT INTO SAN PIPER ROAD, PROCEED INTO KAGISO AVENUE, PROCEED AND PASS KAGISO EXTENSION 12, TURN RIGHT INTO GEBA STREET, PROCEED TO CHAMDOR AND TURN RIGHT INTO FRANSEN STREET, TURN RIGHT INTO MACLEAN STREET, TURN LEFT INTO ADCOCK ROAD, TURN LEFT INTO BARRAT ROAD, TURN LEFT AGAIN INTO LUIPARRDSVLEI STATION MAIN TAXI RANK, DROP OFF AND LOAD.RETURN ROUTE: SAME ROUTE BACK TO SWANNEVILLE (LUSAKA) MAIN TAXI RANK

3) 1276 SEDUMEDI STREET, KAGISO 2,

Gazette Number: WR30 (18 Apr 2012)

TAXI ASSOCIATION

5) 1 x 15 (Seating)

KRUGERSDORP, 1754 GREATER KRUGERSDORP

- 1) AOGPGP0110346 2) DS MAHLABA 3807030279082 1
- 4) LGPGP015678 Renewal of OL
- 6)
- 7.1.) Proposed List of Routes
- 7.1.1.) Minibus taxi-type service
- 7.1.1.1. KAGISO EXT 12, 13, 14 MAIN TAXI RANK AT GEBA STREET (Origin), Monument Shopping Center Taxi Rank (Krugersdorp) (Destination) - GPWRDMGKTA0417(1001FF1000CW00050132)FROM KAGISO EXT 12, 13, 14 MAIN TAXI RANK AT GEBA STREET, LOAD, TURN RIGHT INTO GEBA STREET, TURN LEFT INTO JACOB STREET, AND TURN RIGHT FRASEN STREET, TURN RIGHT INTO MCLEAN, TURN LEFT INTO ADCOCK STREET, PROCEED PASS MAIN STREET, TURN RIGHT INTO BARRAT STREET, TURN LEFT INTO VOORTREKKER ROAD, PROCEED AND TURN RIGHT INTO MONUMENT SHOPPING COMPLEX MAIN TAXI RANK, DROP OFF AND LOAD, RETURN USING THE SAME ROUTE BACK TO KAGISO EXT 12, 13 AND 14 TAXI RANK AT GEBA STREET.
- 7.1.1.2. Kagiso Ext 12 Main Taxi Rank (Origin), LUIPAARDSVLEI STATION MAIN TAXI RANK (Destination) -GPWRDMGKTA0416(1001FC1000CV00050134)FROM KAGISO EXT.12 MAIN TAXI RANK, LOAD, TURN RIGHT INTO GEBA STREET, PROCEED AND TURN LEFT INTO JACOB STREET, PROCEED AND TURN RIGHT INTO FRANSEN STREET, PROCEED AND TURN RIGHT INTO MACLEAN STREET, PROCEED AND TURN LEFT INTO ADCOCK STREET, PROCEED PASS MAIN REEF ROAD, TURN LEFT INTO BARRAT ROAD, TURN LEFT INTO THE LUIPAARDSVLEI STATION MAIN TAXI RANK, DROP OFF AND LOAD. RETURN USING THE SAME ROUTE BACK TO KAGISO MAIN TAXI RANK
- 7.1.1.3. KAGISO MAIN TAXI RANK (SONOP GARAGE) (Origin), Johannesburg Temporary allocated Taxi Rank (C/o Plein and King George Street) (Destination) GPWRDMGKTA0404(1001F91001F710050136)FROM KAGISO MAIN TAXI RANK, LOAD, TURN RIGHT INTO KAGISO AVENUE, PROCEED AND JOIN TUDOR ROAD. TURN LEFT INTO STATION STREET AND TURN RIGHT INTO WINDSOR ROAD, PROCEED AND TURN LEFT INTO LUIPAARD STREET, TURN RIGHT INTO BARRAT ROAD, PROCEED INTO ONTDEKKERS ROAD, PROCEED INTO SMITH STREET, TURN RIGHT INTO KING GEORGE STREET, TURN RIGHT INTO KOORD STREET, DROP OFF AND LOAD.
- 7.1.1.4. Leratong Hospital Main Taxi Rank (Origin), CHAMDOR DROP OFF AND PICK UP POINT AT FRANSEN STREET (Destination) - GPWRDMGKTA0412(1000CO1001FD00050139)FROM LERATONG HOSPITAL MAIN TAXI RANK, LOAD, TURN LEFT INTO ADCOCK STREET, TURN LEFT INTO MCLEAN STREET, PROCEED AND TURN LEFT INTO FRANSEN STREET, TURN LEFT INTO JACOB STREET AND TURN RIGHT INTO ADCOCK AVENUE, PROCEED AND TURN RIGHT INTO LERATONG HOSPITAL MAIN TAXI RANK.DROP OFF AND PICK UP ALONG THE ROUTE
- 7.1.1.5. KAGISO MAIN TAXI RANK (SONOP GARAGE) (Origin), LERATONG HOSPITAL MAIN TAXI RANK (Destination) -GPWRDMGKTA0410(1001F91001FB00050140)FROM KAGISO SONOP MAIN TAXI RANK, LOAD, TURN RIGHT INTO SEBENZISA STREET, TURN LEFT INTO MOOROSI, TURN LEFT INTO THEMBA STREET, AND TURN LEFT INTO KAGISO AVENUE, AND TURN RIGHT INTO SEBENZISA STREET, AND TURN LEFT INTO GEBA STREET, AND TURN RIGHT INTO JACOB STREET, AND TURN RIGHT INTO ADCOCK STREET, AND ENTER THE LERATONG HOSPITAL MAIN TAXI RANK, DROP OFF AND LOAD AND RETURN USING SAME ROUTE.
- 7.1.1.6. KAGISO MAIN TAXI RANK (SONOP GARAGE) (Origin), KRUGERSDORP MAIN TAXI RANK (Pretoria Street) (Destination) - GPWRDMGKTA0409(1001F91000CD00050142)FROM KAGISO SONOP MAIN TAXI RANK, LOAD, TURN RIGHT INTO KAGISO AVENUE, PROCEED TO KAGISO 1, TURN RIGHT INTO DASTILE STREET, PROCEED AND TURN LEFT INTO AINSLIE AVENUE, PROCEED AND TURN LEFT INTO MACLEAN STREET, PROCEED AND TURN RIGHT INTO TUDOR ROAD, PROCEED AND TURN LEFT INTO STATION ROAD, PROCEED AND TURN LEFT INTO WINSOR ROAD, PROCEED AND TURN RIGHT INTO R28 PAARDEKRAAL ROAD, TURN LEFT INTO COMMISSIONER STREET, TURN RIGHT INTO FOUNTAIN STREET, PROCEED AND TURN RIGHT INTO PRETORIA STREET, PROCEED AND ENTER THE KRUGERSDORP PRETORIA STREET MAIN TAXI RANK, DROP OF AND LOAD.

ALTERNATIVE ROUTE: FROM CNR SEBENZISA AND KAGISO DRIVE MINI RANK, TURN LEFT INTO SEBENZISA DRIVE, PROCEED AND PASS KAGISO AVENUE, PROCEED AND TURN LEFT INTO MOOROSI STREET, PROCEED AND TURN LEFT INTO THEMBA DRIVE, PROCEED AND TURN LEFT INTO KAGISO AVENUE, PROCEED AND TURN LEFT INTO OTLEGA DRIVE, PROCEED AND TURN RIGHT INTO K13, PROCEED INTO PAARDEKRAAL DRIVE R28, PROCEED AND TURN LEFT INTO LUIPAARD STREET, PROCEED AND TURN RIGHT INTO MARKET STREET, PROCEED AND TURN LEFT INTO COMMISSIONER STREET, PROCEED AND TURN RIGHT INTO FOUNTAIN STREET, PROCEED AND TURN RIGHT INTO PRETORIA STREET, PROCEED AND ENTER THE KRUGERSDORP PRETORIA STREET MAIN TAXI RANK. RETURN USING SAME ROUTES

7.1.1.7. KAGISO MAIN TAXI RANK (SONOP GARAGE) (Origin), LUIPAARDSVLEI STATION MAIN TAXI RANK (Destination) -GPWRDMGKTA0408(1001F91000CV00050143)FROM KAGISO SONOP MAIN TAXI RANK, LOAD, TURN RIGHT INTO KAGISO AVENUE, PROCEED TO KAGISO 1, TURN RIGHT INTO DASTILE STREET, PROCEED AND TURN LEFT INTO AINSLIE AVENUE, PROCEED AND TURN LEFT INTO MACLEAN STREET, PROCEED AND TURN RIGHT INTO TUDOR ROAD, PROCEED AND TURN LEFT INTO STATION ROAD, PROCEED AND TURN RIGHT INTO WINSOR ROAD, PROCEED AND TURN LEFT MAIN REEF ROAD, PROCEED AND TURN RIGHT INTO BARRAT ROAD, PROCEED AND TURN RIGHT INTO THE LUIPAARDSVLEI STATION MAIN TAXI RANK, DROP OFF AND LOAD. RETURN THE SAME ROUTE DROP OFF AND PICK UP ALONG THE ROUTE.

- 7.1.1.8. KAGISO MAIN TAXI RANK (SONOP GARAGE) (Origin), Monument Shopping Center Taxi Rank (Krugersdorp) (Destination) - GPWRDMGKTA0405(1001F91000CW00050144)FROM KAGISO SONOP MAIN TAXI RANK, LOAD, TURN RIGHT INTO KAGISO AVENUE, PROCEED TO KAGISO 1, TURN RIGHT INTO DASTILE STREET, PROCEED AND TURN LEFT INTO AINSLIE AVE, PROCEED AND TURN LEFT INTO MACLEAN STREET, PROCEED AND TURN RIGHT INTO TUDOR ROAD, PROCEED AND TURN LEFT INTO STATION ROAD, PROCEED AND TURN RIGHT INTO WINSOR ROAD, PROCEED AND TURN LEFT MAIN REEF ROAD, PROCEED AND TURN RIGHT INTO BARRAT ROAD, TURN LEFT RESNICK STREET, PROCEED AND TURN LEFT INTO VOORTREKKER ROAD, PROCEED AND TURN RIGHT INTO ATHOS CENTER TEMPORARY ALLOCATED TAXI RANK DROP OFF AND LOAD AND RETURN BACK USING SAME ROUTE.
- 7.1.1.9. KAGISO MAIN TAXI RANK (SONOP GARAGE) (Origin), Westgate Main Taxi Rank (Roodepoort) (Destination) -GPWRDMGKTA0406(1001F91001F810050145)FROM KAGISO SONOP MAIN TAXI RANK, LOAD, TURN RIGHT INTO KAGISO AVENUE, PROCEED INTO TUDOR ROAD, PROCEED AND TURN LEFT INTO STATION STREET, TURN LEFT INTO WINDSOR ROAD, AND TURN LEFT INTO LUIPAARD ROAD, PROCEED AND TURN RIGHT INTO BARRAT ROAD, TURN RIGHT INTO ONTDEKKERS ROAD, PROCEED AND TURN RIGHT INTO BOONEY-DOONE STREET, TURN RIGHT INTO WEST GATE SHOPPING CENTRE MAIN TAXI RANK. DROP OFF AND LOAD.RETURN BACK USING SAME ROUTE DROP OFF AND LOAD AT WILRO GATE AND PRINCESS CROSSING ON FORWARD AND RETURN TRIPS.
- 7.1.1.1 Kagiso Main Taxi Rank (Kagiso) (Origin), Witpoortjie Shopping Center Temporary allocated Taxi Rank (Destination) -GPWRDMGKTA0402(1000CB1001F500050147)FROM KAGISO MAIN TAXI RANK, LOAD, TURN RIGHT INTO SEBENZISA DRIVE, TURN LEFT INTO GEBA STREET, TURN RIGHT INTO ADCOCK STREET, TURN RIGHT INTO SHANON STREET, TURN LEFT INTO BELL STREET, PROCEED AND TURN RIGHT INTO DUBLIN STREET, PROCEED AND TURN RIGHT INTO OLIVER STREET, TURN RIGHT INTO WITPOORTJIE SHOPPING CENTER TEMPORARY ALLOCATED TAXI RANK. DROP OFF AND LOAD AND RETURN BACK USING SAME ROUTE.

- 1) AOGPGP0199436 2) J Phiri 8208265825084
- 4) LGPGP0112103 Transfer of OL

4) L 6)

- 3) 7099 Ext 03, Merafong, Carletonville, 2499 CARLETONVILLE UNITED TAXI ASSOCIATION
 5) 1 x 13 (Seating)
- Gazette Number: WR30 (18 Apr 2012)

- 7.1.) Proposed List of Routes
- 7.1.1.) Minibus taxi-type service
- 7.1.1.1. CARLETONVILLE MAIN TAXI RANK (Origin), KHUTSONG EXTENSION 3 MAIN TAXI RANK (NXUMALO STREET) (Destination) - GPWRDMCUTA0303(10000M10000E00049932)FROM CARLETONVILLE MAIN TAXI RANK)TURN RIGHT INTO ONYX DRIVE, PROCEED INTO AGATE STR, TURN RIGHT INTO AGNEW ROAD, TURN LEFT INTO N12 TO JOHANNESBURG, TURN RIGHT INTO R558, TURN LEFT AND PROCEED ACROSS RAILWAY LINE INTO LENASIA DRIVE, ENTER LENASIA MAIN TAXI RANK DROP OFF AND PROCEED INTO NERVANE DRIVE, TURN RIGHT INTO N12, TURN LEFT INTO SOUTH GATE SHOPPING MALL MAIN TAXI RANK, DROP OFF ONLY, RETURN TO N12, PROCEED AND TURN LEFT INTO RISSIK STREET, PROCEED AND TURN RIGHT INTO DE VILLIERS STR... PROCEED AND TURN LEFT INTO WANDERES STREET, PROCEED AND TURN LEFT INTO PARK CITY MAIN TAXI RANK DROP OFF LOAD

AND BACK SAME ROUTE.

7.1.1.2. CARLETONVILLE MAIN TAXI RANK (Origin), Deelkraal Mine Taxi Rank (Deelkraal) (Destination) -GPWRDMCUTA0319(10000M10000700049935)FROM CARLETONVILLE MAIN TAXI RANK, TURN LEFT INTO ONYX DRIVE. PROCEED AND TURN RIGHT INTO N12/ R29, TURN LEFT INTO WELVERDIEND / EANDSRAND DRIVE, PROCEED AND TURN RIGHT INTO DEELKRAAL DRIVE, PROCEED AND TURN LEFT INTO DEELKRAAL VILLAGE, DROP OFF AND PICK UP AND PROCEED INTO DEELKRAAL MINE MAIN TAXI RANK DROP PICKUP

AND BACK SAME ROUTE.

7.1.1.3. CARLETONVILLE MAIN TAXI RANK (Origin), WELVERDIEND MAIN TAXI RANK (on 10th Avenue) (Destination) -GPWRDMCUTA0304(10000M10000100049945)FROM CARLETONVILLE MAIN TAXI RANK, TURN RIGHT INTO ONYX DRIVE, TURN LEFT INTO ANNAN ROAD, AND TURN LEFT INTO STATION STREET. PROCEED INTO OBERHOLZER MAIN TAXI RANK PICKUP ONLY, AND PROCEED PASS FRIENDLY SUPERMARKET, PROCEED INTO R501, PROCEED PASS WELVERDIEND POLICE STATION, OFFLOAD AND PICK UP, MAKE A U-TURN AT POLICE STATION AND REJOIN R501, TURN LEFT AND CROSS RAIL-LINE INTO 17TH AVENUE, TURN LEFT INTO 10TH AVENUE, TURN RIGHT INTO WELVERDIEND MAIN TAXI RANK AND

RETURN USING SAME ROUTE

7.1.1.4. CARLETONVILLE MAIN TAXI RANK (Origin), KHUTSONG EXTENSION 3 MAIN TAXI RANK (NXUMALO STREET) (Destination) - GPWRDMCUTA0331(10000M10000E00049948)FROM CARLTONVILLE MAIN TAXI RANK, LOAD, TURN RIGHT INTO ONYX DRIVE, TURN LEFT ANNAN ROAD,TURN LEFT INTO SOUTH STREET, TURN RIGHT INTO ADA STREET, PROCEED AND TURN LEFT INTO WELVERDIEND ROAD, TURN LEFT INTO KHUTSONG SOUTH MAIN TAXI RANK. DROP AND PICK UP, TURN RIGHT INTO SOMPANO STREET, PROCEED AND TURN LEFT INTO MOFOBE STREET, TURN LEFT INTO NXUMALO DRIVE, PROCEED AND TURN RIGHT INTO NZWANZWA DRIVE, TURN LEFT INTO NXUMALO DRIVE, PROCEED INTO KHUTSONG MAIN TAXI RANK ON NXUMALO STREET, DROP OFF AND LOAD,

RETURN THE SAME ROUTE

- 7.1.1.5. CARLETONVILLE MAIN TAXI RANK (Origin), Khutsong South Taxi Rank (Khutsong South) (Destination) -GPWRDMCUTA0303A(10000M10000800049949)FROM CARLTONVILLE MAIN TAXI RANK, LOAD, TURN RIGHT INTO ONYX DRIVE, TURN LEFT INTO ANNAN ROAD, PROCEED AND TURN LEFT INTO SOUTH STREET, TURN RIGHT INTO ADA STREET, PROCEED AND TURN RIGHT INTO OBERHOLZER MAIN TAXI RANK, LOAD AND PROCEED PASS TRAFFIC DEPARTMENT AND JOIN R500, TURN LEFT INTO WELVERDIEND ROAD AND PROCEED TO WATERSEDGE GARAGE, DROP OFF, PROCEED TO LIVING GOLD, DROP OFF AND LOAD, PROCEED AND TURN LEFT INTO KHUTSONG SOUTH MAIN TAXI RANK,DROP OFF AND LOAD ALTERNATE TO ROUTE GPWRDMCUTA0303
- 7.1.1.6. CARLETONVILLE MAIN TAXI RANK (Origin), DEPAN FARMS AND BRANDVLEI FARMS (Destination) -GPWRDMCUTA0329(10000M1001F100049951)FROM CARLTONVILLE MAIN TAXI RANK, TURN RIGHT ONXY DRIVE, TURN RIGHT INTO ANNAN ROAD, PROCEED INTO STATION STREET, TURN LEFT INTO VAN ZYL STREET, LOAD, TURN LEFT INTO ADA ROAD, PROCEED INTO R500, PROCEED TO DEPAN FARMS, DROP OFF AND LOAD, PROCEED PASS FOURWAY STOP, TURN RIGHT INTO KRUGERSDORP ROAD, PROCEED TO BRANDTVLEI, DROP OFF AND PICK UP AT BRANDTVLEI GARAGE, MAKE A U-TURN AND RETURN BACK THE SAME ROUTE
- 7.1.1.7. KHUTSONG EXTENSION 3 MAIN TAXI RANK (NXUMALO STREET) (Origin), WELVERDIEND MAIN TAXI RANK (on 10th Avenue) (Destination) GPWRDMCUTA0336(10000E10000100049953)FROM KHUTSONG MAIN TAXI RANK ON NXUMALO STREET, TURN LEFT INTO NZWANZWA DRIVE, PROCEED AND TURN RIGHT INTO SOMPANE DRIVE,

PROCEED AND TURN RIGHT INTO WEVERDIEND ROAD, DROP OFF AND LOAD, PROCEED AND TURN LEFT INTO SEVENTEETH AVENUE, TURN RIGHT INTO TENTH AVENUE, PROCEED AND ENTER THE WELVERDIEND MAIN TAXI RANK ON 10TH AVENUE,

RETURN BACK THE SAME ROUTE

7.1.1.8. KHUTSONG EXTENSION 3 MAIN TAXI RANK (NXUMALO STREET) (Origin), Carletonville Taxi Rank (EXT 7& 9) (Destination) - GPWRDMCUTA0334(10000E1001EW00049954)FROM KHUTSONG MAIN TAXI RANK ON NXUMALO STREET, TÚRN LEFT INTO NZWANZWA DRIVE, PROCEED ÁND TURN RIGHT INTO SOMPANE DRIVE, TURN LEFT INTO WELVERDIEND ROAD, PROCEED AND TURN RIGHT INTO R500, PROCEED AND TURN LEFT AFTER THE BRIDGE INTO STATION STREET, PROCEED AND TURN LEFT INTO PAUL KRUGER STREET, TURN RIGHT INTO ONYX DRIVE, TURN RIGHT INTO CORRONATION STREET, TURN LEFT INTO BLOUBERG STREET, DROP OFF AND PICK UP ALL THE WAY

AND RETURN ALONG THE SAME ROUTE

7.1.1.9. KHUTSONG EXTENSION 3 MAIN TAXI RANK (NXUMALO STREET) (Origin), Carletonville Taxi Rank (EXT 7& 9) (Destination) - GPWRDMCUTA0335(10000E1001EW00049955)FROM KHUTSONG MAIN TAXI RANK ON NXUMALO STREET, TÚRN LEFT INTO NZWANZWA DRIVE, PROCEED ÁND TURN RIGHT INTO SOMPANE DRIVE, TURN LEFT INTO WELVERDIEND ROAD, PROCEED AND TURN RIGHT INTO R500, PROCEED AND TURN LEFT AFTER THE BRIDGE INTO STATION STREET, PROCEED AND TURN LEFT INTO PAUL KRUGER STREET, TURN RIGHT INTO ONYX DRIVE, TURN RIGHT INTO CORRONATION STREET, TURN LEFT INTO BLOUBERG STREET, DROP OFF. PICK UP ALL THE WAY ON RETURN DROP OFF AND PICK UP AT CHECKER'S STORE

AND RETURN ALONG THE SAME ROUTE

1) AOGPGP0110105 2) ZINAKILE EDWIN MATATI 6 6404125415081

- 4) not available New OI
- 6)
- 7.1.) Proposed List of Routes
- 7.1.1.) Minibus taxi-type service
- 7.1.1.1. KHUTSONG EXTENSION 3 MAIN TAXI RANK (NXUMALO STREET) (Origin), WELVERDIEND MAIN TAXI RANK (on 10th Avenue) (Destination) - GPWRDMCUTA0336(10000E10000100049953)FROM KHUTSONG MAIN TAXI RANK ON NXUMALO STREET, TURN LEFT INTO NZWANZWA DRIVE, PROCEED AND TURN RIGHT INTO SOMPANE DRIVE, PROCEED AND TURN RIGHT INTO WEVERDIEND ROAD, DROP OFF AND LOAD, PROCEED AND TURN LEFT INTO SEVENTEETH AVENUE, TURN RIGHT INTO TENTH AVENUE, PROCEED AND ENTER THE WELVERDIEND MAIN TAXI RANK ON 10TH AVENUE,

RETURN BACK THE SAME ROUTE

7.1.1.2. KHUTSONG EXTENSION 3 MAIN TAXI RANK (NXUMALO STREET) (Origin), Carletonville Taxi Rank (EXT 7& 9) (Destination) - GPWRDMCUTA0334(10000E1001EW00049954)FROM KHUTSONG MAIN TAXI RANK ON NXUMALO STREET, TÚRN LEFT INTO NZWANZWA DRIVE, PROCEED ÁND TURN RIGHT INTO SOMPANE DRIVE, TURN LEFT INTO WELVERDIEND ROAD, PROCEED AND TURN RIGHT INTO R500, PROCEED AND TURN LEFT AFTER THE BRIDGE INTO STATION STREET, PROCEED AND TURN LEFT INTO PAUL KRUGER STREET, TURN RIGHT INTO ONYX DRIVE, TURN RIGHT INTO CORRONATION STREET, TURN LEFT INTO BLOUBERG STREET, DROP OFF AND PICK UP ALL THE WAY

AND RETURN ALONG THE SAME ROUTE

7.1.1.3. KHUTSONG EXTENSION 3 MAIN TAXI RANK (NXUMALO STREET) (Origin), Carletonville Taxi Rank (EXT 7& 9) (Destination) - GPWRDMCUTA0335(10000E1001EW00049955)FROM KHUTSONG MAIN TAXI RANK ON NXUMALO STREET, TURN LEFT INTO NZWANZWA DRIVE, PROCEED AND TURN RIGHT INTO SOMPANE DRIVE, TURN LEFT INTO WELVERDIEND ROAD, PROCEED AND TURN RIGHT INTO R500, PROCEED AND TURN LEFT AFTER THE BRIDGE INTO STATION STREET, PROCEED AND TURN LEFT INTO PAUL KRUGER STREET, TURN RIGHT INTO ONYX DRIVE, TURN RIGHT INTO CORRONATION STREET, TURN LEFT INTO BLOUBERG STREET, DROP OFF, PICK UP ALL THE WAY ON RETURN DROP OFF AND PICK UP AT CHECKER'S STORE

AND RETURN ALONG THE SAME ROUTE

7.1.1.4. CARLETONVILLE MAIN TAXI RANK (Origin), HARMONY GOLD MINE TAXI RANK (Destination) -GPWRDMCUTA0337(10000M1001EY00049956)FROM THE CARLETONVILLE MAIN TAXI RANK, TURN LEFT INTO ONYX DRIVE. PROCEED TO CHECKERS, DROP OFF AND LOAD, PROCEED AND TURN RIGHT INTO N12 / R29, PROCEED AND TURN LEFT INTO HARMONEY DRIVE, PROCEED INTO HARMONY MINE NO.1 TAXI RANK, DROP OFF AND PICK UP, RETURN TO HARMONY DRIVE AND PROCEED TO HARMONY MINE NO. 3 TAXI RANK DROP AND PICK UP.

RETURN THE SAME ROUTE

7.1.1.5. CARLETONVILLE MAIN TAXI RANK (Origin), JOHANNESBURG PARK CITY MAIN TAXI RANK (Destination) -GPWRDM(CUTA)0313(10000M1001S010119737)FROM CARLETONVILLE MAIN TAXI RANK)TURN RIGHT INTO ONYX DRIVE, PROCEED INTO AGATE STR, TURN RIGHT INTO AGNEW ROAD, TURN LEFT INTO N12 TO JOHANNESBURG, TURN RIGHT INTO R558, TURN LEFT AND PROCEED ACROSS RAILWAY LINE INTO LENASIA DRIVE, ENTER LENASIA MAIN TAXI RANK DROP OFF AND PROCEED INTO NERVANE DRIVE, TURN RIGHT INTO N12. TURN LEFT INTO SOUTH GATE SHOPPING MALL MAIN TAXI RANK, DROP OFF ONLY, RETURN TO N12, PROCEED AND TURN LEFT INTO RISSIK STREET, PROCEED AND TURN RIGHT INTO DE VILLIERS STR. PROCEED AND TURN LEFT INTO WANDERES STREET, PROCEED AND TURN LEFT INTO PARK CITY MAIN TAXI RANK DROP OFF LOAD

AND BACK SAME ROUTE.

7.1.1.6. CARLETONVILLE MAIN TAXI RANK (Origin), KHUTSONG EXTENSION 3 MAIN TAXI RANK (NXUMALO STREET) (Destination) - GPWRDMCUTA0303(10000M10000E00049932)FROM CARLETONVILLE MAIN TAXI RANK)TURN RIGHT INTO ONYX DRIVE, PROCEED INTO AGATE STR, TURN RIGHT INTO AGNEW ROAD, TURN LEFT INTO N12 TO JOHANNESBURG, TURN RIGHT INTO R558, TURN LEFT AND PROCEED ACROSS RAILWAY LINE INTO LENASIA DRIVE, ENTER LENASIA MAIN TAXI RANK DROP OFF AND PROCEED INTO NERVANE DRIVE, TURN RIGHT INTO N12, TURN LEFT INTO SOUTH GATE SHOPPING MALL MAIN TAXI RANK, DROP OFF ONLY, RETURN TO N12, PROCEED AND TURN LEFT INTO RISSIK STREET, PROCEED AND TURN RIGHT INTO DE VILLIERS STR.,

- 3) 4417 KHAYALETHU SECTION, KUTSONG, CARLETONVILLE, 2499 CARLETONVILLE UNITED TAXI ASSOCIATION 5) 1 x 13 (Seating)
- Gazette Number: WR30 (18 Apr 2012)

PROCEED AND TURN LEFT INTO WANDERES STREET, PROCEED AND TURN LEFT INTO PARK CITY MAIN TAXI RANK DROP OFF LOAD

AND BACK SAME ROUTE.

7.1.1.7. CARLETONVILLE MAIN TAXI RANK (Origin), Deelkraal Mine Taxi Rank (Deelkraal) (Destination) -GPWRDMCUTA0319(10000M10000700049935)FROM CARLETONVILLE MAIN TAXI RANK, TURN LEFT INTO ONYX DRIVE. PROCEED AND TURN RIGHT INTO N12/ R29, TURN LEFT INTO WELVERDIEND / EANDSRAND DRIVE, PROCEED AND TURN RIGHT INTO DEELKRAAL DRIVE, PROCEED AND TURN LEFT INTO DEELKRAAL VILLAGE, DROP OFF AND PICK UP AND PROCEED INTO DEELKRAAL MINE MAIN TAXI RANK DROP PICKUP

AND BACK SAME ROUTE.

7.1.1.8. CARLETONVILLE MAIN TAXI RANK (Origin), Blyvoor Mine Taxi Rank (Blyvoor Rank) (Destination) -GPWRDMCUTA0305(10000M10000C00049937)FROM CARLETONVILLE MAIN TAXI RANK, TURN LEFT, INTO ONYX DRIVE, PROCEED, TURN LEFT INTO DOLOMITE DRIVE, PROCEED AND TURN RIGHT INTO N12 / R 29, TURN LEFT INTO BLYVOOR DRIVE, TURN LEFT INTO BLYVOOR VILLAGE MAIN TAXI RANK, DROP OFF AND PICKUP, PROCEED TO NEW VILLAGE SETTLEMENT, TURN RIGHT INTO VALHALLA STREET DROP OFF AND PICK UP, PROCEED INTO 40TH AVE, PROCEED AND CURVE INTO 35TH AVENUE, PROCEED INTO NO. 2 AND NO. 3 MINE TAXI RANK DROP OFF PICKUP

AND BACK SAME ROUTE.

7.1.1.9. CARLETONVILLE MAIN TAXI RANK (Origin), Tshwane Main Taxi Rank (Bloed Street) (Destination) -GPWRDMCUTA0345(10000M1001EV10049938)FROM CARLETONVILLE MAIN TAXI RANK, TURN RIGHT INTO ONYX DRIVE, TURN LEFT INTO ANNAN ROAD, TURN LEFT INTO STATION STREET, TURN LEFT INTO TARLTON, PROCEED INTO R500 PASS TRAFFIC DEPARTMENT, PASS DE PAN SETTLEMENT, TURN RIGHT INTO N14, TURN RIGHT AT THE T-JUNCTION INTO HEKPOORT/KRUGERSDORP ROAD, TURN LEFT TO REJOIN N14, TURN LEFT AT 4 WAY- STOP AT MULDERSDRIFT GARAGE, DROP OFF ONLY PROCEED AND TURN LEFT INTO CENTURION MAIN TAXI RANK, DROP OFF ONLY, PROCEED INTO R28 AND ENTER BOSMAN STREET TURN RIGHT INTO SOUTHPANSBERG STREET AND ENTER BLOED STREET MAIN TAXI RANK DROP OFF,

RETURN: TURN LEFT INTO SCHUBBAT STREET, PROCEED TO R28, PROCEED AND RETURN BACK THE SAME ROUTE

7.1.1.1 CARLETONVILLE MAIN TAXI RANK (Origin), Baragwanath Hospital Main Taxi Rank (old Potchefstroom Road) (Destination) - GPWRDMCUTA0312(10000M10008210049939)FROM CARLETONVILLE MAIN TAXI RANK, TURN RIGHT INTO ONYX DRIVE, PROCEED INTO AGATE STREET, TURN RIGHT INTO AGNEW ROAD, TURN LEFT INTO N12 TO JOHANNESBURG, TURN LEFT INTO R68, TURN RIGHT INTO OLD POTCH RD (SOWETO), PROCEED PASS MOROKA POLICE STATION INTO BARAGWANATH HOSPITAL MAIN TAXI RANK, DROP OFF AND LOAD

AND BACK SAME ROUTE.

7.1.1.1 CARLETONVILLE MAIN TAXI RANK (Origin), Leratong Hospital Main Taxi Rank (Destination) -GPWRDMCUTA0315(10000M1000CO10049941)FROM CARLETONVILLE MAIN TAXI RANK, TURN RIGHT INTO ONYX DRIVE. PROCEED INTO AGATE STREET. TURN RIGHT INTO AGNEW ROAD, TURN LEFT INTO N12 TO JOHANNESBURG, TURN LEFT INTO R28, PROCEED PASS RANDFONTEIN INTO MAIN REEF ROAD TO KRUGERSDORP, TURN LEFT INTO MONUMENT ROAD, PROCEED INTO KRUGER STREET, TURN LEFT INTO LUIPAARD MAIN TAXI RANK DROP OFF ONLY AND PROCEED LEFT INTO PRETORIA STREET, PROCEED INTO KRUGERSDORP MAIN TAXI RANK, DROP OFF ONLY, PROCEED AND TURN RIGHT INTO R558, PROCEED INTO ADCOCK ROAD, PROCEED INTO LERATONG HOSPITAL MAIN TAXI RANK DROP AND LOAD,

BACK THE SAME ROUTE

7.1.1.1 CARLETONVILLE MAIN TAXI RANK (Origin), WESTONARIA MAIN TAXI RANK (DAVIES STREET) (Destination) -GPWRDMCUTA0338(10000M1000VO10049942)FROM CARLETONVILLE MAIN TAXI RANK, TURN RIGHT INTO ONYX DRIVE, PROCEED INTO AGATE STREET. TURN RIGHT INTO AGNEW ROAD, TURN LEFT INTO N12, PROCEED AND TURN RIGHT INTO BLIGNAUT LAAN, PROCEED INTO VAN REEBECK STREET, TURN LEFT INTO DAVIE STREET, PROCEED AND ENTER THE WESTONARIA MAIN TAXI RANK,

RETURN THE SAME ROUTE

7.1.1.1 CARLETONVILLE MAIN TAXI RANK (Origin), COROBRICKOR MAIN TAXI RANK (Destination) -GPWRDMCUTA0328(10000M1001F000049944)FROM CARLETONVILLE MAIN TAXI RANK, TURN RIGHT INTO ONYX DRIVE, PROCEED INTO AGATE STREET. TURN RIGHT INTO AGNEW ROAD, TURN LEFT INTO N12, PROCEED TO CEMENTATION, DROP OFF ONLY, PROCEED AND TURN RIGHT INTO LEEUWPOORT DRIVE, PROCEED TO LEEUWPOORT SQUATERS CAMP, PROCEED TO LEEUWPOORT MAIN TAXI RANK, DROP-PICKUP, AND REJOIN LEEUWPOORT DR. TURN RIGHT INTO N12, TURN LEFT INTO COROBRICKOR MAIN TAXI RANK

AND BACK THE SAME ROUTE

7.1.1.1 CARLETONVILLE MAIN TAXI RANK (Origin), WELVERDIEND MAIN TAXI RANK (on 10th Avenue) (Destination) -GPWRDMCUTA0304(10000M10000100049945)FROM CARLETONVILLE MAIN TAXI RANK, TURN RIGHT INTO ONYX DRIVE, TURN LEFT INTO ANNAN ROAD, AND TURN LEFT INTO STATION STREET. PROCEED INTO OBERHOLZER MAIN TAXI RANK PICKUP ONLY, AND PROCEED PASS FRIENDLY SUPERMARKET, PROCEED INTO R501, PROCEED PASS WELVERDIEND POLICE STATION, OFFLOAD AND PICK UP, MAKE A U-TURN AT POLICE STATION AND REJOIN R501, TURN LEFT AND CROSS RAIL-LINE INTO 17TH AVENUE, TURN LEFT INTO 10TH AVENUE, TURN RIGHT INTO WELVERDIEND MAIN TAXI RANK AND

RETURN USING SAME ROUTE

7.1.1.1 CARLETONVILLE MAIN TAXI RANK (Origin), EAST DRIEFONTEIN MINE TAXI RANK (Driefontein) (Destination) -GPWRDMCUTA0321(10000M10000P00049946)FROM CARLETONVILLE MAIN TAXI RANK,TURN RIGHT INTO ONYX DRIVE, PROCEED INTO AGATE STREET, TURN RIGHT INTO AGNEW ROAD, TURN LEFT INTO N12, PROCEED TO CEMENTATION, DROP OFF, PROCEED AND TURN RIGHT INTO LEEUWPOORT DRIVE, TURN RIGHT INTO EAST DRIEFONTEIN MINE TAXI RANK AND

BACK THE SAME ROUTE.

- 7.1.1.1 CARLETONVILLE MAIN TAXI RANK (Origin), WESTDRIEFONTEIN MINE TAXI RANK (Westdriefontein) (Destination) -GPWRDMCUTA0322(10000M10000Q00049947)FROM CARLETONVILLE MAIN TAXI RANK, TURN RIGHT INTO ONYX DRIVE, PROCEED INTO AGATE STREET, TURN RIGHT INTO AGNEW ROAD, TURN LEFT INTO N12, TURN RIGHT INTO PRIVATE ROAD, DROP OFF AT MARRIED COUTERS, PROCEED TO NO. 4 MINE TAXI RANK, DROP OFF AND PICK UP, RETURN THE SAME ROUTE
- 7.1.1.1 CARLETONVILLE MAIN TAXI RANK (Origin), KHUTSONG EXTENSION 3 MAIN TAXI RANK (NXUMALO STREET) (Destination) - GPWRDMCUTA0331(10000M10000E00049948)FROM CARLTONVILLE MAIN TAXI RANK, LOAD, TURN RIGHT INTO ONYX DRIVE, TURN LEFT ANNAN ROAD,TURN LEFT INTO SOUTH STREET, TURN RIGHT INTO ADA STREET, PROCEED AND TURN LEFT INTO WELVERDIEND ROAD, TURN LEFT INTO KHUTSONG SOUTH MAIN TAXI RANK. DROP AND PICK UP, TURN RIGHT INTO SOMPANO STREET, PROCEED AND TURN LEFT INTO MOFOBE STREET, TURN LEFT INTO NXUMALO DRIVE, PROCEED AND TURN RIGHT INTO NZWANZWA DRIVE, TURN LEFT INTO NXUMALO DRIVE, PROCEED INTO KHUTSONG MAIN TAXI RANK ON NXUMALO STREET, DROP OFF AND LOAD,

RETURN THE SAME ROUTE

- 7.1.1.1 CARLETONVILLE MAIN TAXI RANK (Origin), Khutsong South Taxi Rank (Khutsong South) (Destination) -GPWRDMCUTA0303A(10000M10000800049949)FROM CARLTONVILLE MAIN TAXI RANK, LOAD, TURN RIGHT INTO ONYX DRIVE, TURN LEFT INTO ANNAN ROAD, PROCEED AND TURN LEFT INTO SOUTH STREET, TURN RIGHT INTO ADA STREET, PROCEED AND TURN RIGHT INTO OBERHOLZER MAIN TAXI RANK, LOAD AND PROCEED PASS TRAFFIC DEPARTMENT AND JOIN R500, TURN LEFT INTO WELVERDIEND ROAD AND PROCEED TO WATERSEDGE GARAGE, DROP OFF, PROCEED TO LIVING GOLD, DROP OFF AND LOAD, PROCEED AND TURN LEFT INTO KHUTSONG SOUTH MAIN TAXI RANK,DROP OFF AND LOAD ALTERNATE TO ROUTE GPWRDMCUTA0303
- 7.1.1.1 CARLETONVILLE MAIN TAXI RANK (Origin), MPONENG MINE TAXI RANK (Western Deep levels South) (Destination) -GPWRDMCUTA0324(10000M1001EZ00049950)FROM CARLTONVILLE MAIN TAXI RANK, TURN RIGHT INTO ONYX DRIVE, TURN RIGHT INTO ANNAN ROAD, PROCEED INTO R500, PROCEED TO WALMASERU SETTLEMENT, DROP OFF AND PICK UP, TURN RIGHT INTO PRIVATE ROAD AND PROCEED TO MPONENG MINE TAXI RANK AND

RETURN THE SAME ROUTE

- 7.1.1.2 CARLETONVILLE MAIN TAXI RANK (Origin), DEPAN FARMS AND BRANDVLEI FARMS (Destination) -GPWRDMCUTA0329(10000M1001F100049951)FROM CARLTONVILLE MAIN TAXI RANK, TURN RIGHT ONXY DRIVE, TURN RIGHT INTO ANNAN ROAD, PROCEED INTO STATION STREET, TURN LEFT INTO VAN ZYL STREET, LOAD, TURN LEFT INTO ADA ROAD, PROCEED INTO R500, PROCEED TO DEPAN FARMS, DROP OFF AND LOAD, PROCEED PASS FOURWAY STOP, TURN RIGHT INTO KRUGERSDORP ROAD, PROCEED TO BRANDTVLEI, DROP OFF AND PICK UP AT BRANDTVLEI GARAGE, MAKE A U-TURN AND RETURN BACK THE SAME ROUTE
- 7.1.1.2 CARLETONVILLE MAIN TAXI RANK (Origin), NEW INDUSTRIAL (HAWLAGE STREET TAXI RANK) (Destination) -GPWRDMCUTA0333(10000M1001EX00049952)FROM CARLTONVILLE MAIN TAXI RANK,TURN RIGHT INTO ONYX DRIVE, PROCEED INTO ARGATE STREET, TURN RIGHT INTO AGNEW ROAD, PROCEED ACROSS RAILWAY LINE, TURN LEFT INTO HAWLAGE STREET, PROCEED AND ENTER INTO INDUSTRIA AREA HAWLAGE STREET TAXI RANK,

3) 4417 KHAYALETHU SECTION, KUTSONG,

Gazette Number: WR30 (18 Apr 2012)

TAXI ASSOCIATION

5) 1 x 13 (Seating)

CARLETONVILLE, 2499 CARLETONVILLE UNITED

RETURN THE SAME ROUTE

1) AOGPGP0110117 2) ZINAKILE EDWIN MATATI 3 6404125415081

4) not available New OL

6)

7.1.) Proposed List of Routes

- 7.1.1.) Minibus taxi-type service
- 7.1.1.1. CARLETONVILLE MAIN TAXI RANK (Origin), NEW INDUSTRIAL (HAWLAGE STREET TAXI RANK) (Destination) -GPWRDMCUTA0333(10000M1001EX00049952)FROM CARLTONVILLE MAIN TAXI RANK, TURN RIGHT INTO ONYX DRIVE, PROCEED INTO ARGATE STREET, TURN RIGHT INTO AGNEW ROAD, PROCEED ACROSS RAILWAY LINE, TURN LEFT INTO HAWLAGE STREET, PROCEED AND ENTER INTO INDUSTRIA AREA HAWLAGE STREET TAXI RANK,

RETURN THE SAME ROUTE

7.1.1.2. CARLETONVILLE MAIN TAXI RANK (Origin), JOHANNESBURG PARK CITY MAIN TAXI RANK (Destination) -GPWRDM(CUTA)0313(10000M1001S010119737)FROM CARLETONVILLE MAIN TAXI RANK)TURN RIGHT INTO ONYX DRIVE, PROCEED INTO AGATE STR, TURN RIGHT INTO AGNEW ROAD, TURN LEFT INTO N12 TO JOHANNESBURG, TURN RIGHT INTO R558, TURN LEFT AND PROCEED ACROSS RAILWAY LINE INTO LENASIA DRIVE, ENTER LENASIA MAIN TAXI RANK DROP OFF AND PROCEED INTO NERVANE DRIVE, TURN RIGHT INTO N12, TURN LEFT INTO SOUTH GATE SHOPPING MALL MAIN TAXI RANK, DROP OFF ONLY, RETURN TO N12, PROCEED AND TURN LEFT INTO RISSIK STREET, PROCEED AND TURN RIGHT INTO DE VILLIERS STR.. PROCEED AND TURN LEFT INTO WANDERES STREET, PROCEED AND TURN LEFT INTO PARK CITY MAIN TAXI RANK DROP OFF LOAD

AND BACK SAME ROUTE.

- 7.1.1.3. CARLETONVILLE MAIN TAXI RANK (Origin), DEPAN FARMS AND BRANDVLEI FARMS (Destination) -GPWRDMCUTA0329(10000M1001F100049951)FROM CARLTONVILLE MAIN TAXI RANK, TURN RIGHT ONXY DRIVE, TURN RIGHT INTO ANNAN ROAD, PROCEED INTO STATION STREET, TURN LEFT INTO VAN ZYL STREET, LOAD, TURN LEFT INTO ADA ROAD, PROCEED INTO R500, PROCEED TO DEPAN FARMS, DROP OFF AND LOAD, PROCEED PASS FOURWAY STOP, TURN RIGHT INTO KRUGERSDORP ROAD, PROCEED TO BRANDTVLEI, DROP OFF AND PICK UP AT BRANDTVLEI GARAGE, MAKE A U-TURN AND RETURN BACK THE SAME ROUTE
- 7.1.1.4. CARLETONVILLE MAIN TAXI RANK (Origin), MPONENG MINE TAXI RANK (Western Deep levels South) (Destination) -GPWRDMCUTA0324(10000M1001EZ00049950)FROM CARLTONVILLE MAIN TAXI RANK, TURN RIGHT INTO ONYX DRIVE, TURN RIGHT INTO ANNAN ROAD, PROCEED INTO R500, PROCEED TO WALMASERU SETTLEMENT, DROP OFF AND PICK UP, TURN RIGHT INTO PRIVATE ROAD AND PROCEED TO MPONENG MINE TAXI RANK AND

RETURN THE SAME ROUTE

- 7.1.1.5. CARLETONVILLE MAIN TAXI RANK (Origin), Khutsong South Taxi Rank (Khutsong South) (Destination) -GPWRDMCUTA0303A(10000M10000800049949)FROM CARLTONVILLE MAIN TAXI RANK, LOAD, TURN RIGHT INTO ONYX DRIVE, TURN LEFT INTO ANNAN ROAD, PROCEED AND TURN LEFT INTO SOUTH STREET, TURN RIGHT INTO ADA STREET, PROCEED AND TURN RIGHT INTO OBERHOLZER MAIN TAXI RANK, LOAD AND PROCEED PASS TRAFFIC DEPARTMENT AND JOIN R500, TURN LEFT INTO WELVERDIEND ROAD AND PROCEED TO WATERSEDGE GARAGE, DROP OFF, PROCEED TO LIVING GOLD, DROP OFF AND LOAD, PROCEED AND TURN LEFT INTO KHUTSONG SOUTH MAIN TAXI RANK,DROP OFF AND LOAD ALTERNATE TO ROUTE GPWRDMCUTA0303
- 7.1.1.6. CARLETONVILLE MAIN TAXI RANK (Origin), WESTDRIEFONTEIN MINE TAXI RANK (Westdriefontein) (Destination) -GPWRDMCUTA0322(10000M10000Q00049947)FROM CARLETONVILLE MAIN TAXI RANK, TURN RIGHT INTO ONYX DRIVE, PROCEED INTO AGATE STREET, TURN RIGHT INTO AGNEW ROAD, TURN LEFT INTO N12, TURN RIGHT INTO PRIVATE ROAD, DROP OFF AT MARRIED COUTERS, PROCEED TO NO. 4 MINE TAXI RANK, DROP OFF AND PICK UP, RETURN THE SAME ROUTE
- 7.1.1.7. CARLETONVILLE MAIN TAXI RANK (Origin), KHUTSONG EXTENSION 3 MAIN TAXI RANK (NXUMALO STREET)

(Destination) - GPWRDMCUTA0331(10000M10000E00049948)FROM CARLTONVILLE MAIN TAXI RANK, LOAD, TURN RIGHT INTO ONYX DRIVE, TURN LEFT ANNAN ROAD,TURN LEFT INTO SOUTH STREET, TURN RIGHT INTO ADA STREET, PROCEED AND TURN LEFT INTO WELVERDIEND ROAD, TURN LEFT INTO KHUTSONG SOUTH MAIN TAXI RANK. DROP AND PICK UP, TURN RIGHT INTO SOMPANO STREET, PROCEED AND TURN LEFT INTO MOFOBE STREET, TURN LEFT INTO NXUMALO DRIVE, PROCEED AND TURN RIGHT INTO NZWANZWA DRIVE, TURN LEFT INTO NXUMALO DRIVE, PROCEED INTO KHUTSONG MAIN TAXI RANK ON NXUMALO STREET, DROP OFF AND LOAD,

RETURN THE SAME ROUTE

7.1.1.8. CARLETONVILLE MAIN TAXI RANK (Origin), EAST DRIEFONTEIN MINE TAXI RANK (Driefontein) (Destination) -GPWRDMCUTA0321(10000M10000P00049946)FROM CARLETONVILLE MAIN TAXI RANK,TURN RIGHT INTO ONYX DRIVE, PROCEED INTO AGATE STREET, TURN RIGHT INTO AGNEW ROAD, TURN LEFT INTO N12, PROCEED TO CEMENTATION, DROP OFF, PROCEED AND TURN RIGHT INTO LEEUWPOORT DRIVE, TURN RIGHT INTO EAST DRIEFONTEIN MINE TAXI RANK AND

BACK THE SAME ROUTE.

7.1.1.9. CARLETONVILLE MAIN TAXI RANK (Origin), WELVERDIEND MAIN TAXI RANK (on 10th Avenue) (Destination) -GPWRDMCUTA0304(10000M10000100049945)FROM CARLETONVILLE MAIN TAXI RANK, TURN RIGHT INTO ONYX DRIVE, TURN LEFT INTO ANNAN ROAD, AND TURN LEFT INTO STATION STREET. PROCEED INTO OBERHOLZER MAIN TAXI RANK PICKUP ONLY, AND PROCEED PASS FRIENDLY SUPERMARKET, PROCEED INTO R501, PROCEED PASS WELVERDIEND POLICE STATION, OFFLOAD AND PICK UP, MAKE A U-TURN AT POLICE STATION AND REJOIN R501, TURN LEFT AND CROSS RAIL-LINE INTO 17TH AVENUE, TURN LEFT INTO 10TH AVENUE, TURN RIGHT INTO WELVERDIEND MAIN TAXI RANK AND

RETURN USING SAME ROUTE

7.1.1.1 CARLETONVILLE MAIN TAXI RANK (Origin), WESTONARIA MAIN TAXI RANK (DAVIES STREET) (Destination) -GPWRDMCUTA0338(10000M1000VO10049942)FROM CARLETONVILLE MAIN TAXI RANK, TURN RIGHT INTO ONYX DRIVE, PROCEED INTO AGATE STREET. TURN RIGHT INTO AGNEW ROAD, TURN LEFT INTO N12, PROCEED AND TURN RIGHT INTO BLIGNAUT LAAN, PROCEED INTO VAN REEBECK STREET, TURN LEFT INTO DAVIE STREET, PROCEED AND ENTER THE WESTONARIA MAIN TAXI RANK,

RETURN THE SAME ROUTE

7.1.1.1 CARLETONVILLE MAIN TAXI RANK (Origin), COROBRICKOR MAIN TAXI RANK (Destination) -GPWRDMCUTA0328(10000M1001F000049944)FROM CARLETONVILLE MAIN TAXI RANK, TURN RIGHT INTO ONYX DRIVE, PROCEED INTO AGATE STREET. TURN RIGHT INTO AGNEW ROAD, TURN LEFT INTO N12, PROCEED TO CEMENTATION, DROP OFF ONLY, PROCEED AND TURN RIGHT INTO LEEUWPOORT DRIVE, PROCEED TO LEEUWPOORT SQUATERS CAMP, PROCEED TO LEEUWPOORT MAIN TAXI RANK, DROP-PICKUP, AND REJOIN LEEUWPOORT DR. TURN RIGHT INTO N12, TURN LEFT INTO COROBRICKOR MAIN TAXI RANK

AND BACK THE SAME ROUTE

7.1.1.1 CARLETONVILLE MAIN TAXI RANK (Origin), Leratong Hospital Main Taxi Rank (Destination) -GPWRDMCUTA0315(10000M1000CO10049941)FROM CARLETONVILLE MAIN TAXI RANK, TURN RIGHT INTO ONYX DRIVE. PROCEED INTO AGATE STREET. TURN RIGHT INTO AGNEW ROAD, TURN LEFT INTO N12 TO JOHANNESBURG, TURN LEFT INTO R28, PROCEED PASS RANDFONTEIN INTO MAIN REEF ROAD TO KRUGERSDORP, TURN LEFT INTO MONUMENT ROAD, PROCEED INTO KRUGER STREET, TURN LEFT INTO LUIPAARD MAIN TAXI RANK DROP OFF ONLY AND PROCEED LEFT INTO PRETORIA STREET, PROCEED INTO KRUGERSDORP MAIN TAXI RANK, DROP OFF ONLY, PROCEED AND TURN RIGHT INTO R558, PROCEED INTO ADCOCK ROAD, PROCEED INTO LERATONG HOSPITAL MAIN TAXI RANK DROP AND LOAD,

BACK THE SAME ROUTE

7.1.1.1 CARLETONVILLE MAIN TAXI RANK (Origin), Baragwanath Hospital Main Taxi Rank (old Potchefstroom Road) (Destination) - GPWRDMCUTA0312(10000M10008210049939)FROM CARLETONVILLE MAIN TAXI RANK, TURN RIGHT INTO ONYX DRIVE, PROCEED INTO AGATE STREET, TURN RIGHT INTO AGNEW ROAD, TURN LEFT INTO N12 TO JOHANNESBURG, TURN LEFT INTO R68, TURN RIGHT INTO OLD POTCH RD (SOWETO), PROCEED PASS MOROKA POLICE STATION INTO BARAGWANATH HOSPITAL MAIN TAXI RANK, DROP OFF AND LOAD

AND BACK SAME ROUTE.

7.1.1.1 CARLETONVILLE MAIN TAXI RANK (Origin), Blyvoor Mine Taxi Rank (Blyvoor Rank) (Destination) -GPWRDMCUTA0305(10000M10000C00049937)FROM CARLETONVILLE MAIN TAXI RANK, TURN LEFT, INTO ONYX DRIVE, PROCEED, TURN LEFT INTO DOLOMITE DRIVE, PROCEED AND TURN RIGHT INTO N12 / R 29, TURN LEFT INTO BLYVOOR DRIVE, TURN LEFT INTO BLYVOOR VILLAGE MAIN TAXI RANK, DROP OFF AND PICKUP, PROCEED TO NEW VILLAGE SETTLEMENT, TURN RIGHT INTO VALHALLA STREET DROP OFF AND PICK UP, PROCEED INTO 40TH AVE, PROCEED AND CURVE INTO 35TH AVENUE, PROCEED INTO NO. 2 AND NO. 3 MINE TAXI RANK DROP OFF PICKUP

AND BACK SAME ROUTE.

7.1.1.1 CARLETONVILLE MAIN TAXI RANK (Origin), Tshwane Main Taxi Rank (Bloed Street) (Destination) -GPWRDMCUTA0345(10000M1001EV10049938)FROM CARLETONVILLE MAIN TAXI RANK, TURN RIGHT INTO ONYX DRIVE, TURN LEFT INTO ANNAN ROAD, TURN LEFT INTO STATION STREET, TURN LEFT INTO TARLTON, PROCEED INTO R500 PASS TRAFFIC DEPARTMENT, PASS DE PAN SETTLEMENT, TURN RIGHT INTO N14, TURN RIGHT AT THE T-JUNCTION INTO HEKPOORT/KRUGERSDORP ROAD, TURN LEFT TO REJOIN N14, TURN LEFT AT 4 WAY- STOP AT MULDERSDRIFT GARAGE, DROP OFF ONLY PROCEED AND TURN LEFT INTO CENTURION MAIN TAXI RANK, DROP OFF ONLY, PROCEED INTO R28 AND ENTER BOSMAN STREET TURN RIGHT INTO SOUTHPANSBERG STREET AND ENTER BLOED STREET MAIN TAXI RANK DROP OFF,

RETURN: TURN LEFT INTO SCHUBBAT STREET, PROCEED TO R28, PROCEED AND RETURN BACK THE SAME ROUTE

7.1.1.1 CARLETONVILLE MAIN TAXI RANK (Origin), Deelkraal Mine Taxi Rank (Deelkraal) (Destination) -GPWRDMCUTA0319(10000M10000700049935)FROM CARLETONVILLE MAIN TAXI RANK, TURN LEFT INTO ONYX DRIVE. PROCEED AND TURN RIGHT INTO N12/ R29, TURN LEFT INTO WELVERDIEND / EANDSRAND DRIVE, PROCEED AND TURN RIGHT INTO DEELKRAAL DRIVE, PROCEED AND TURN LEFT INTO DEELKRAAL VILLAGE, DROP OFF AND PICK UP AND PROCEED INTO DEELKRAAL MINE MAIN TAXI RANK DROP PICKUP

AND BACK SAME ROUTE.

7.1.1.1 CARLETONVILLE MAIN TAXI RANK (Origin), KHUTSONG EXTENSION 3 MAIN TAXI RANK (NXUMALO STREET) (Destination) - GPWRDMCUTA0303(10000M10000E00049932)FROM CARLETONVILLE MAIN TAXI RANK)TURN RIGHT INTO ONYX DRIVE, PROCEED INTO AGATE STR, TURN RIGHT INTO AGNEW ROAD, TURN LEFT INTO N12 TO JOHANNESBURG, TURN RIGHT INTO R558, TURN LEFT AND PROCEED ACROSS RAILWAY LINE INTO LENASIA DRIVE, ENTER LENASIA MAIN TAXI RANK DROP OFF AND PROCEED INTO NERVANE DRIVE, TURN RIGHT INTO N12, TURN LEFT INTO SOUTH GATE SHOPPING MALL MAIN TAXI RANK, DROP OFF ONLY, RETURN TO N12, PROCEED AND TURN LEFT INTO RISSIK STREET, PROCEED AND TURN RIGHT INTO DE VILLIERS STR... PROCEED AND TURN LEFT INTO WANDERES STREET, PROCEED AND TURN LEFT INTO PARK CITY MAIN TAXI RANK DROP OFF LOAD

AND BACK SAME ROUTE.

7.1.1.1 KHUTSONG EXTENSION 3 MAIN TAXI RANK (NXUMALO STREET) (Origin), WELVERDIEND MAIN TAXI RANK (on 10th Avenue) (Destination) - GPWRDMCUTA0336(10000E10000100049953)FROM KHUTSONG MAIN TAXI RANK ON NXUMALO STREET, TURN LEFT INTO NZWANZWA DRIVE, PROCEED AND TURN RIGHT INTO SOMPANE DRIVE, PROCEED AND TURN RIGHT INTO WEVERDIEND ROAD, DROP OFF AND LOAD, PROCEED AND TURN LEFT INTO SEVENTEETH AVENUE, TURN RIGHT INTO TENTH AVENUE, PROCEED AND ENTER THE WELVERDIEND MAIN TAXI RANK ON 10TH AVENUE,

RETURN BACK THE SAME ROUTE

7.1.1.1 KHUTSONG EXTENSION 3 MAIN TAXI RANK (NXUMALO STREET) (Origin), Carletonville Taxi Rank (EXT 7& 9) (Destination) - GPWRDMCUTA0335(10000E1001EW00049955)FROM KHUTSONG MAIN TAXI RANK ON NXUMALO STREET, TURN LEFT INTO NZWANZWA DRIVE, PROCEED AND TURN RIGHT INTO SOMPANE DRIVE, TURN LEFT INTO WELVERDIEND ROAD, PROCEED AND TURN RIGHT INTO R500, PROCEED AND TURN LEFT AFTER THE BRIDGE INTO STATION STREET, PROCEED AND TURN LEFT INTO PAUL KRUGER STREET, TURN RIGHT INTO ONYX DRIVE, TURN RIGHT INTO CORRONATION STREET, TURN LEFT INTO BLOUBERG STREET, DROP OFF, PICK UP ALL THE WAY ON RETURN DROP OFF AND PICK UP AT CHECKER'S STORE

AND RETURN ALONG THE SAME ROUTE

7.1.1.2 CARLETONVILLE MAIN TAXI RANK (Origin), HARMONY GOLD MINE TAXI RANK (Destination) -GPWRDMCUTA0337(10000M1001EY00049956)FROM THE CARLETONVILLE MAIN TAXI RANK, TURN LEFT INTO ONYX DRIVE. PROCEED TO CHECKERS, DROP OFF AND LOAD, PROCEED AND TURN RIGHT INTO N12 / R29, PROCEED AND TURN LEFT INTO HARMONEY DRIVE, PROCEED INTO HARMONY MINE NO.1 TAXI RANK, DROP OFF AND PICK UP, RETURN TO HARMONY DRIVE AND PROCEED TO HARMONY MINE NO. 3 TAXI RANK DROP AND PICK UP,

RETURN THE SAME ROUTE

7.1.1.2 KHUTSONG EXTENSION 3 MAIN TAXI RANK (NXUMALO STREET) (Origin), Carletonville Taxi Rank (EXT 7& 9) (Destination) - GPWRDMCUTA0334(10000E1001EW00049954)FROM KHUTSONG MAIN TAXI RANK ON NXUMALO STREET, TURN LEFT INTO NZWANZWA DRIVE, PROCEED AND TURN RIGHT INTO SOMPANE DRIVE, TURN LEFT INTO WELVERDIEND ROAD, PROCEED AND TURN RIGHT INTO R500, PROCEED AND TURN LEFT AFTER THE BRIDGE INTO STATION STREET, PROCEED AND TURN LEFT INTO PAUL KRUGER STREET, TURN RIGHT INTO ONYX DRIVE, TURN RIGHT INTO CORRONATION STREET, TURN LEFT INTO BLOUBERG STREET, DROP OFF AND PICK UP ALL THE WAY

AND RETURN ALONG THE SAME ROUTE

1) AOGPGP01101 6	17 2) ZINAKILE EDWIN MATATI 6404125415081	3) 4417 KHAYALETHU SECTION, KUTSONG, CARLETONVILLE, 2499 CARLETONVILLE UNITED TAXI ASSOCIATION
not available	New OL	5) 1 x 14 (Seating)
6)		Gazette Number: WR30 (18 Apr 2012)

7.1.) Proposed List of Routes

7.1.1.) Minibus taxi-type service

7.1.1.1. KHUTSONG EXTENSION 3 MAIN TAXI RANK (NXUMALO STREET) (Origin), Carletonville Taxi Rank (EXT 7& 9) (Destination) - GPWRDMCUTA0334(10000E1001EW00049954)FROM KHUTSONG MAIN TAXI RANK ON NXUMALO STREET, TURN LEFT INTO NZWANZWA DRIVE, PROCEED AND TURN RIGHT INTO SOMPANE DRIVE, TURN LEFT INTO WELVERDIEND ROAD, PROCEED AND TURN RIGHT INTO R500, PROCEED AND TURN LEFT AFTER THE BRIDGE INTO STATION STREET, PROCEED AND TURN LEFT INTO PAUL KRUGER STREET, TURN RIGHT INTO ONYX DRIVE, TURN RIGHT INTO CORRONATION STREET, TURN LEFT INTO BLOUBERG STREET, DROP OFF AND PICK UP ALL THE WAY

AND RETURN ALONG THE SAME ROUTE

7.1.1.2. KHUTSONG EXTENSION 3 MAIN TAXI RANK (NXUMALO STREET) (Origin), Carletonville Taxi Rank (EXT 7& 9) (Destination) - GPWRDMCUTA0335(10000E1001EW00049955)FROM KHUTSONG MAIN TAXI RANK ON NXUMALO STREET, TURN LEFT INTO NZWANZWA DRIVE, PROCEED AND TURN RIGHT INTO SOMPANE DRIVE, TURN LEFT INTO WELVERDIEND ROAD, PROCEED AND TURN RIGHT INTO R500, PROCEED AND TURN LEFT AFTER THE BRIDGE INTO STATION STREET, PROCEED AND TURN LEFT INTO PAUL KRUGER STREET, TURN RIGHT INTO ONYX DRIVE, TURN RIGHT INTO CORRONATION STREET, TURN LEFT INTO BLOUBERG STREET, DROP OFF, PICK UP ALL THE WAY

ON RETURN DROP OFF AND PICK UP AT CHECKER'S STORE

AND RETURN ALONG THE SAME ROUTE

7.1.1.3. CARLETONVILLE MAIN TAXI RANK (Origin), HARMONY GOLD MINE TAXI RANK (Destination) -GPWRDMCUTA0337(10000M1001EY00049956)FROM THE CARLETONVILLE MAIN TAXI RANK, TURN LEFT INTO ONYX DRIVE. PROCEED TO CHECKERS, DROP OFF AND LOAD, PROCEED AND TURN RIGHT INTO N12 / R29, PROCEED AND TURN LEFT INTO HARMONEY DRIVE, PROCEED INTO HARMONY MINE NO.1 TAXI RANK, DROP OFF AND PICK UP, RETURN TO HARMONY DRIVE AND PROCEED TO HARMONY MINE NO. 3 TAXI RANK DROP AND PICK UP,

RETURN THE SAME ROUTE

7.1.1.4. CARLETONVILLE MAIN TAXI RANK (Origin), JOHANNESBURG PARK CITY MAIN TAXI RANK (Destination) -GPWRDM(CUTA)0313(10000M1001S010119737)FROM CARLETONVILLE MAIN TAXI RANK)TURN RIGHT INTO ONYX DRIVE, PROCEED INTO AGATE STR, TURN RIGHT INTO AGNEW ROAD, TURN LEFT INTO N12 TO JOHANNESBURG, TURN RIGHT INTO R558, TURN LEFT AND PROCEED ACROSS RAILWAY LINE INTO LENASIA DRIVE, ENTER LENASIA MAIN TAXI RANK DROP OFF AND PROCEED INTO NERVANE DRIVE, TURN RIGHT INTO N12, TURN LEFT INTO SOUTH GATE SHOPPING MALL MAIN TAXI RANK, DROP OFF ONLY, RETURN TO N12, PROCEED AND TURN LEFT INTO RISSIK STREET, PROCEED AND TURN RIGHT INTO DE VILLIERS STR.. PROCEED AND TURN LEFT INTO WANDERES STREET, PROCEED AND TURN LEFT INTO PARK CITY MAIN TAXI RANK DROP OFF LOAD

AND BACK SAME ROUTE.

7.1.1.5. CARLETONVILLE MAIN TAXI RANK (Origin), KHUTSONG EXTENSION 3 MAIN TAXI RANK (NXUMALO STREET) (Destination) - GPWRDMCUTA0303(10000M10000E00049932)FROM CARLETONVILLE MAIN TAXI RANK)TURN RIGHT INTO ONYX DRIVE, PROCEED INTO AGATE STR, TURN RIGHT INTO AGNEW ROAD, TURN LEFT INTO N12 TO JOHANNESBURG, TURN RIGHT INTO R558, TURN LEFT AND PROCEED ACROSS RAILWAY LINE INTO LENASIA DRIVE, ENTER LENASIA MAIN TAXI RANK DROP OFF AND PROCEED INTO NERVANE DRIVE, TURN RIGHT INTO N12, TURN LEFT INTO SOUTH GATE SHOPPING MALL MAIN TAXI RANK, DROP OFF ONLY, RETURN TO N12, PROCEED AND TURN LEFT INTO RISSIK STREET, PROCEED AND TURN RIGHT INTO DE VILLIERS STR... PROCEED AND TURN LEFT INTO WANDERES STREET, PROCEED AND TURN LEFT INTO PARK CITY MAIN TAXI RANK DROP OFF LOAD

AND BACK SAME ROUTE.

7.1.1.6. CARLETONVILLE MAIN TAXI RANK (Origin), Deelkraal Mine Taxi Rank (Deelkraal) (Destination) -GPWRDMCUTA0319(10000M10000700049935)FROM CARLETONVILLE MAIN TAXI RANK, TURN LEFT INTO ONYX DRIVE. PROCEED AND TURN RIGHT INTO N12/ R29, TURN LEFT INTO WELVERDIEND / EANDSRAND DRIVE, PROCEED AND TURN RIGHT INTO DEELKRAAL DRIVE, PROCEED AND TURN LEFT INTO DEELKRAAL VILLAGE, DROP OFF AND PICK UP AND PROCEED INTO DEELKRAAL MINE MAIN TAXI RANK DROP PICKUP

AND BACK SAME ROUTE.

7.1.1.7. CARLETONVILLE MAIN TAXI RANK (Origin), Blyvoor Mine Taxi Rank (Blyvoor Rank) (Destination) -GPWRDMCUTA0305(10000M10000C00049937)FROM CARLETONVILLE MAIN TAXI RANK, TURN LEFT, INTO ONYX DRIVE, PROCEED, TURN LEFT INTO DOLOMITE DRIVE, PROCEED AND TURN RIGHT INTO N12 / R 29, TURN LEFT INTO BLYVOOR DRIVE, TURN LEFT INTO BLYVOOR VILLAGE MAIN TAXI RANK, DROP OFF AND PICKUP, PROCEED TO NEW VILLAGE SETTLEMENT, TURN RIGHT INTO VALHALLA STREET DROP OFF AND PICK UP, PROCEED INTO 40TH AVE, PROCEED AND CURVE INTO 35TH AVENUE, PROCEED INTO NO. 2 AND NO. 3 MINE TAXI RANK DROP OFF PICKUP

AND BACK SAME ROUTE.

7.1.1.8. CARLETONVILLE MAIN TAXI RANK (Origin), Tshwane Main Taxi Rank (Bloed Street) (Destination) -GPWRDMCUTA0345(10000M1001EV10049938)FROM CARLETONVILLE MAIN TAXI RANK, TURN RIGHT INTO ONYX DRIVE, TURN LEFT INTO ANNAN ROAD, TURN LEFT INTO STATION STREET, TURN LEFT INTO TARLTON, PROCEED INTO R500 PASS TRAFFIC DEPARTMENT, PASS DE PAN SETTLEMENT, TURN RIGHT INTO N14, TURN RIGHT AT THE T-JUNCTION INTO HEKPOORT/KRUGERSDORP ROAD, TURN LEFT TO REJOIN N14, TURN LEFT AT 4 WAY- STOP AT MULDERSDRIFT GARAGE, DROP OFF ONLY PROCEED AND TURN LEFT INTO CENTURION MAIN TAXI RANK, DROP OFF ONLY, PROCEED INTO R28 AND ENTER BOSMAN STREET TURN RIGHT INTO SOUTHPANSBERG STREET AND ENTER BLOED STREET MAIN TAXI RANK DROP OFF,

RETURN: TURN LEFT INTO SCHUBBAT STREET, PROCEED TO R28, PROCEED AND RETURN BACK THE SAME ROUTE

7.1.1.9. CARLETONVILLE MAIN TAXI RANK (Origin), Baragwanath Hospital Main Taxi Rank (old Potchefstroom Road) (Destination) - GPWRDMCUTA0312(10000M10008210049939)FROM CARLETONVILLE MAIN TAXI RANK, TURN RIGHT INTO ONYX DRIVE, PROCEED INTO AGATE STREET, TURN RIGHT INTO AGNEW ROAD, TURN LEFT INTO N12 TO JOHANNESBURG, TURN LEFT INTO R68, TURN RIGHT INTO OLD POTCH RD (SOWETO), PROCEED PASS MOROKA POLICE STATION INTO BARAGWANATH HOSPITAL MAIN TAXI RANK, DROP OFF AND LOAD

AND BACK SAME ROUTE.

7.1.1.1 CARLETONVILLE MAIN TAXI RANK (Origin), Leratong Hospital Main Taxi Rank (Destination) -GPWRDMCUTA0315(10000M1000CO10049941)FROM CARLETONVILLE MAIN TAXI RANK, TURN RIGHT INTO ONYX DRIVE. PROCEED INTO AGATE STREET. TURN RIGHT INTO AGNEW ROAD, TURN LEFT INTO N12 TO JOHANNESBURG, TURN LEFT INTO R28, PROCEED PASS RANDFONTEIN INTO MAIN REEF ROAD TO KRUGERSDORP, TURN LEFT INTO MONUMENT ROAD, PROCEED INTO KRUGER STREET, TURN LEFT INTO LUIPAARD MAIN TAXI RANK DROP OFF ONLY AND PROCEED LEFT INTO PRETORIA STREET, PROCEED INTO KRUGERSDORP MAIN TAXI RANK, DROP OFF ONLY, PROCEED AND TURN RIGHT INTO R558, PROCEED INTO ADCOCK ROAD, PROCEED INTO LERATONG HOSPITAL MAIN TAXI RANK DROP AND LOAD.

BACK THE SAME ROUTE

7.1.1.1 CARLETONVILLE MAIN TAXI RANK (Origin), WESTONARIA MAIN TAXI RANK (DAVIES STREET) (Destination) -GPWRDMCUTA0338(10000M1000VO10049942)FROM CARLETONVILLE MAIN TAXI RANK, TURN RIGHT INTO ONYX DRIVE, PROCEED INTO AGATE STREET. TURN RIGHT INTO AGNEW ROAD, TURN LEFT INTO N12, PROCEED AND TURN RIGHT INTO BLIGNAUT LAAN, PROCEED INTO VAN REEBECK STREET, TURN LEFT INTO DAVIE STREET, PROCEED AND ENTER THE WESTONARIA MAIN TAXI RANK,

RETURN THE SAME ROUTE

7.1.1.1 CARLETONVILLE MAIN TAXI RANK (Origin), COROBRICKOR MAIN TAXI RANK (Destination) -GPWRDMCUTA0328(10000M1001F000049944)FROM CARLETONVILLE MAIN TAXI RANK, TURN RIGHT INTO ONYX DRIVE, PROCEED INTO AGATE STREET. TURN RIGHT INTO AGNEW ROAD, TURN LEFT INTO N12, PROCEED TO CEMENTATION, DROP OFF ONLY, PROCEED AND TURN RIGHT INTO LEEUWPOORT DRIVE, PROCEED TO LEEUWPOORT SQUATERS CAMP, PROCEED TO LEEUWPOORT MAIN TAXI RANK, DROP-PICKUP, AND REJOIN LEEUWPOORT DR. TURN RIGHT INTO N12, TURN LEFT INTO COROBRICKOR MAIN TAXI RANK

AND BACK THE SAME ROUTE

7.1.1.1 CARLETONVILLE MAIN TAXI RANK (Origin), WELVERDIEND MAIN TAXI RANK (on 10th Avenue) (Destination) -GPWRDMCUTA0304(10000M10000100049945)FROM CARLETONVILLE MAIN TAXI RANK, TURN RIGHT INTO ONYX DRIVE, TURN LEFT INTO ANNAN ROAD, AND TURN LEFT INTO STATION STREET. PROCEED INTO OBERHOLZER MAIN TAXI RANK PICKUP ONLY, AND PROCEED PASS FRIENDLY SUPERMARKET, PROCEED INTO R501, PROCEED PASS WELVERDIEND POLICE STATION, OFFLOAD AND PICK UP, MAKE A U-TURN AT POLICE STATION AND REJOIN R501, TURN LEFT AND CROSS RAIL-LINE INTO 17TH AVENUE, TURN LEFT INTO 10TH AVENUE, TURN RIGHT INTO WELVERDIEND MAIN TAXI RANK AND

RETURN USING SAME ROUTE

7.1.1.1 CARLETONVILLE MAIN TAXI RANK (Origin), EAST DRIEFONTEIN MINE TAXI RANK (Driefontein) (Destination) -GPWRDMCUTA0321(10000M10000P00049946)FROM CARLETONVILLE MAIN TAXI RANK,TURN RIGHT INTO ONYX DRIVE, PROCEED INTO AGATE STREET, TURN RIGHT INTO AGNEW ROAD, TURN LEFT INTO N12, PROCEED TO CEMENTATION, DROP OFF, PROCEED AND TURN RIGHT INTO LEEUWPOORT DRIVE, TURN RIGHT INTO EAST DRIEFONTEIN MINE TAXI RANK AND

BACK THE SAME ROUTE.

- 7.1.1.1 CARLETONVILLE MAIN TAXI RANK (Origin), WESTDRIEFONTEIN MINE TAXI RANK (Westdriefontein) (Destination) -GPWRDMCUTA0322(10000M10000Q00049947)FROM CARLETONVILLE MAIN TAXI RANK, TURN RIGHT INTO ONYX DRIVE, PROCEED INTO AGATE STREET, TURN RIGHT INTO AGNEW ROAD, TURN LEFT INTO N12, TURN RIGHT INTO PRIVATE ROAD, DROP OFF AT MARRIED COUTERS, PROCEED TO NO. 4 MINE TAXI RANK, DROP OFF AND PICK UP, RETURN THE SAME ROUTE
- 7.1.1.1 CARLETONVILLE MAIN TAXI RANK (Origin), KHUTSONG EXTENSION 3 MAIN TAXI RANK (NXUMALO STREET) (Destination) - GPWRDMCUTA0331(10000M10000E00049948)FROM CARLTONVILLE MAIN TAXI RANK, LOAD, TURN RIGHT INTO ONYX DRIVE, TURN LEFT ANNAN ROAD,TURN LEFT INTO SOUTH STREET, TURN RIGHT INTO ADA STREET, PROCEED AND TURN LEFT INTO WELVERDIEND ROAD, TURN LEFT INTO KHUTSONG SOUTH MAIN TAXI RANK. DROP AND PICK UP, TURN RIGHT INTO SOMPANO STREET, PROCEED AND TURN LEFT INTO MOFOBE STREET, TURN LEFT INTO NXUMALO DRIVE, PROCEED AND TURN RIGHT INTO NZWANZWA DRIVE, TURN LEFT INTO NXUMALO DRIVE, PROCEED INTO KHUTSONG MAIN TAXI RANK ON NXUMALO STREET, DROP OFF AND LOAD,

RETURN THE SAME ROUTE

- 7.1.1.1 CARLETONVILLE MAIN TAXI RANK (Origin), Khutsong South Taxi Rank (Khutsong South) (Destination) -GPWRDMCUTA0303A(10000M10000800049949)FROM CARLTONVILLE MAIN TAXI RANK, LOAD, TURN RIGHT INTO ONYX DRIVE, TURN LEFT INTO ANNAN ROAD, PROCEED AND TURN LEFT INTO SOUTH STREET, TURN RIGHT INTO ADA STREET, PROCEED AND TURN RIGHT INTO OBERHOLZER MAIN TAXI RANK, LOAD AND PROCEED PASS TRAFFIC DEPARTMENT AND JOIN R500, TURN LEFT INTO WELVERDIEND ROAD AND PROCEED TO WATERSEDGE GARAGE, DROP OFF, PROCEED TO LIVING GOLD, DROP OFF AND LOAD, PROCEED AND TURN LEFT INTO KHUTSONG SOUTH MAIN TAXI RANK,DROP OFF AND LOAD ALTERNATE TO ROUTE GPWRDMCUTA0303
- 7.1.1.1 CARLETONVILLE MAIN TAXI RANK (Origin), MPONENG MINE TAXI RANK (Western Deep levels South) (Destination) -GPWRDMCUTA0324(10000M1001EZ00049950)FROM CARLTONVILLE MAIN TAXI RANK, TURN RIGHT INTO ONYX DRIVE, TURN RIGHT INTO ANNAN ROAD, PROCEED INTO R500, PROCEED TO WALMASERU SETTLEMENT, DROP OFF AND PICK UP, TURN RIGHT INTO PRIVATE ROAD AND PROCEED TO MPONENG MINE TAXI RANK AND

RETURN THE SAME ROUTE

- 7.1.1.1 CARLETONVILLE MAIN TAXI RANK (Origin), DEPAN FARMS AND BRANDVLEI FARMS (Destination) -GPWRDMCUTA0329(10000M1001F100049951)FROM CARLTONVILLE MAIN TAXI RANK, TURN RIGHT ONXY DRIVE, TURN RIGHT INTO ANNAN ROAD, PROCEED INTO STATION STREET, TURN LEFT INTO VAN ZYL STREET, LOAD, TURN LEFT INTO ADA ROAD, PROCEED INTO R500, PROCEED TO DEPAN FARMS, DROP OFF AND LOAD, PROCEED PASS FOURWAY STOP, TURN RIGHT INTO KRUGERSDORP ROAD, PROCEED TO BRANDTVLEI, DROP OFF AND PICK UP AT BRANDTVLEI GARAGE, MAKE A U-TURN AND RETURN BACK THE SAME ROUTE
- 7.1.1.2 CARLETONVILLE MAIN TAXI RANK (Origin), NEW INDUSTRIAL (HAWLAGE STREET TAXI RANK) (Destination) -GPWRDMCUTA0333(10000M1001EX00049952)FROM CARLTONVILLE MAIN TAXI RANK, TURN RIGHT INTO ONYX DRIVE, PROCEED INTO ARGATE STREET, TURN RIGHT INTO AGNEW ROAD, PROCEED ACROSS RAILWAY LINE, TURN LEFT INTO HAWLAGE STREET, PROCEED AND ENTER INTO INDUSTRIA AREA HAWLAGE STREET TAXI RANK,

RETURN THE SAME ROUTE

7.1.1.2 KHUTSONG EXTENSION 3 MAIN TAXI RANK (NXUMALO STREET) (Origin), WELVERDIEND MAIN TAXI RANK (on 10th Avenue) (Destination) - GPWRDMCUTA0336(10000E10000100049953)FROM KHUTSONG MAIN TAXI RANK ON NXUMALO STREET, TURN LEFT INTO NZWANZWA DRIVE, PROCEED AND TURN RIGHT INTO SOMPANE DRIVE, PROCEED AND TURN RIGHT INTO WEVERDIEND ROAD, DROP OFF AND LOAD, PROCEED AND TURN LEFT INTO SEVENTEETH AVENUE, TURN RIGHT INTO TENTH AVENUE, PROCEED AND ENTER THE WELVERDIEND MAIN TAXI RANK ON 10TH AVENUE,

RETURN BACK THE SAME ROUTE

1) AOGPGP0110118 2) RJ MATSOSO 6805085554083 1	3) 1131 KHUTSONG SOUTH, KHUTSONG, CARLETONVILLE, 2499 CARLETONVILLE UNITED TAXI ASSOCIATION
4) not available New OL	5) 1 x 14 (Seating)
6)	Gazette Number: WR30 (18 Apr 2012)

7.1.) Proposed List of Routes

- 7.1.1.) Minibus taxi-type service
- 7.1.1.1. CARLETONVILLE MAIN TAXI RANK (Origin), NEW INDUSTRIAL (HAWLAGE STREET TAXI RANK) (Destination) -GPWRDMCUTA0333(10000M1001EX00049952)FROM CARLTONVILLE MAIN TAXI RANK, TURN RIGHT INTO ONYX DRIVE, PROCEED INTO ARGATE STREET, TURN RIGHT INTO AGNEW ROAD, PROCEED ACROSS RAILWAY LINE, TURN LEFT INTO HAWLAGE STREET, PROCEED AND ENTER INTO INDUSTRIA AREA HAWLAGE STREET TAXI RANK,

RETURN THE SAME ROUTE

7.1.1.2. KHUTSONG EXTENSION 3 MAIN TAXI RANK (NXUMALO STREET) (Origin), WELVERDIEND MAIN TAXI RANK (on 10th Avenue) (Destination) - GPWRDMCUTA0336(10000E10000100049953)FROM KHUTSONG MAIN TAXI RANK ON NXUMALO STREET, TURN LEFT INTO NZWANZWA DRIVE, PROCEED AND TURN RIGHT INTO SOMPANE DRIVE, PROCEED AND TURN RIGHT INTO WEVERDIEND ROAD, DROP OFF AND LOAD, PROCEED AND TURN LEFT INTO SEVENTEETH AVENUE, TURN RIGHT INTO TENTH AVENUE, PROCEED AND ENTER THE WELVERDIEND MAIN TAXI RANK ON 10TH AVENUE,

RETURN BACK THE SAME ROUTE

7.1.1.3. CARLETONVILLE MAIN TAXI RANK (Origin), MPONENG MINE TAXI RANK (Western Deep levels South) (Destination) -GPWRDMCUTA0324(10000M1001EZ00049950)FROM CARLTONVILLE MAIN TAXI RANK, TURN RIGHT INTO ONYX DRIVE, TURN RIGHT INTO ANNAN ROAD, PROCEED INTO R500, PROCEED TO WALMASERU SETTLEMENT, DROP OFF AND PICK UP, TURN RIGHT INTO PRIVATE ROAD AND PROCEED TO MPONENG MINE TAXI RANK AND

RETURN THE SAME ROUTE

- 7.1.1.4. CARLETONVILLE MAIN TAXI RANK (Origin), DEPAN FARMS AND BRANDVLEI FARMS (Destination) -GPWRDMCUTA0329(10000M1001F100049951)FROM CARLTONVILLE MAIN TAXI RANK, TURN RIGHT ONXY DRIVE, TURN RIGHT INTO ANNAN ROAD, PROCEED INTO STATION STREET, TURN LEFT INTO VAN ZYL STREET, LOAD, TURN LEFT INTO ADA ROAD, PROCEED INTO R500, PROCEED TO DEPAN FARMS, DROP OFF AND LOAD, PROCEED PASS FOURWAY STOP, TURN RIGHT INTO KRUGERSDORP ROAD, PROCEED TO BRANDTVLEI, DROP OFF AND PICK UP AT BRANDTVLEI GARAGE, MAKE A U-TURN AND RETURN BACK THE SAME ROUTE
- 7.1.1.5. CARLETONVILLE MAIN TAXI RANK (Origin), KHUTSONG EXTENSION 3 MAIN TAXI RANK (NXUMALO STREET) (Destination) - GPWRDMCUTA0331(10000M10000E00049948)FROM CARLTONVILLE MAIN TAXI RANK, LOAD, TURN RIGHT INTO ONYX DRIVE, TURN LEFT ANNAN ROAD,TURN LEFT INTO SOUTH STREET, TURN RIGHT INTO ADA STREET, PROCEED AND TURN LEFT INTO WELVERDIEND ROAD, TURN LEFT INTO KHUTSONG SOUTH MAIN TAXI RANK. DROP AND PICK UP, TURN RIGHT INTO SOMPANO STREET, PROCEED AND TURN LEFT INTO MOFOBE STREET, TURN LEFT INTO NXUMALO DRIVE, PROCEED AND TURN RIGHT INTO NZWANZWA DRIVE, TURN LEFT INTO NXUMALO DRIVE, PROCEED INTO KHUTSONG MAIN TAXI RANK ON NXUMALO STREET, DROP OFF AND LOAD,

RETURN THE SAME ROUTE

- 7.1.1.6. CARLETONVILLE MAIN TAXI RANK (Origin), Khutsong South Taxi Rank (Khutsong South) (Destination) -GPWRDMCUTA0303A(10000M10000800049949)FROM CARLTONVILLE MAIN TAXI RANK, LOAD, TURN RIGHT INTO ONYX DRIVE, TURN LEFT INTO ANNAN ROAD, PROCEED AND TURN LEFT INTO SOUTH STREET, TURN RIGHT INTO ADA STREET, PROCEED AND TURN RIGHT INTO OBERHOLZER MAIN TAXI RANK, LOAD AND PROCEED PASS TRAFFIC DEPARTMENT AND JOIN R500, TURN LEFT INTO WELVERDIEND ROAD AND PROCEED TO WATERSEDGE GARAGE, DROP OFF, PROCEED TO LIVING GOLD, DROP OFF AND LOAD, PROCEED AND TURN LEFT INTO KHUTSONG SOUTH MAIN TAXI RANK,DROP OFF AND LOAD ALTERNATE TO ROUTE GPWRDMCUTA0303
- 7.1.1.7. CARLETONVILLE MAIN TAXI RANK (Origin), EAST DRIEFONTEIN MINE TAXI RANK (Driefontein) (Destination) -GPWRDMCUTA0321(10000M10000P00049946)FROM CARLETONVILLE MAIN TAXI RANK, TURN RIGHT INTO ONYX DRIVE, PROCEED INTO AGATE STREET, TURN RIGHT INTO AGNEW ROAD, TURN LEFT INTO N12, PROCEED TO CEMENTATION, DROP OFF, PROCEED AND TURN RIGHT INTO LEEUWPOORT DRIVE, TURN RIGHT INTO EAST DRIEFONTEIN MINE TAXI RANK AND

BACK THE SAME ROUTE.

- 7.1.1.8. CARLETONVILLE MAIN TAXI RANK (Origin), WESTDRIEFONTEIN MINE TAXI RANK (Westdriefontein) (Destination) -GPWRDMCUTA0322(10000M10000Q00049947)FROM CARLETONVILLE MAIN TAXI RANK, TURN RIGHT INTO ONYX DRIVE, PROCEED INTO AGATE STREET, TURN RIGHT INTO AGNEW ROAD, TURN LEFT INTO N12, TURN RIGHT INTO PRIVATE ROAD, DROP OFF AT MARRIED COUTERS, PROCEED TO NO. 4 MINE TAXI RANK, DROP OFF AND PICK UP, RETURN THE SAME ROUTE
- 7.1.1.9. CARLETONVILLE MAIN TAXI RANK (Origin), COROBRICKOR MAIN TAXI RANK (Destination) -GPWRDMCUTA0328(10000M1001F000049944)FROM CARLETONVILLE MAIN TAXI RANK, TURN RIGHT INTO ONYX DRIVE, PROCEED INTO AGATE STREET. TURN RIGHT INTO AGNEW ROAD, TURN LEFT INTO N12, PROCEED TO CEMENTATION, DROP OFF ONLY, PROCEED AND TURN RIGHT INTO LEEUWPOORT DRIVE, PROCEED TO LEEUWPOORT SQUATERS CAMP, PROCEED TO LEEUWPOORT MAIN TAXI RANK, DROP-PICKUP, AND REJOIN LEEUWPOORT DR. TURN RIGHT INTO N12, TURN LEFT INTO COROBRICKOR MAIN TAXI RANK

AND BACK THE SAME ROUTE

7.1.1.1 CARLETONVILLE MAIN TAXI RANK (Origin), WELVERDIEND MAIN TAXI RANK (on 10th Avenue) (Destination) -GPWRDMCUTA0304(10000M10000100049945)FROM CARLETONVILLE MAIN TAXI RANK, TURN RIGHT INTO ONYX DRIVE, TURN LEFT INTO ANNAN ROAD, AND TURN LEFT INTO STATION STREET. PROCEED INTO OBERHOLZER MAIN TAXI RANK PICKUP ONLY, AND PROCEED PASS FRIENDLY SUPERMARKET, PROCEED INTO R501, PROCEED PASS WELVERDIEND POLICE STATION, OFFLOAD AND PICK UP, MAKE A U-TURN AT POLICE STATION AND REJOIN R501, TURN LEFT AND CROSS RAIL-LINE INTO 17TH AVENUE, TURN LEFT INTO 10TH AVENUE, TURN RIGHT INTO WELVERDIEND MAIN TAXI RANK AND

RETURN USING SAME ROUTE

7.1.1.1 CARLETONVILLE MAIN TAXI RANK (Origin), Leratong Hospital Main Taxi Rank (Destination) -GPWRDMCUTA0315(10000M1000CO10049941)FROM CARLETONVILLE MAIN TAXI RANK, TURN RIGHT INTO ONYX DRIVE. PROCEED INTO AGATE STREET. TURN RIGHT INTO AGNEW ROAD, TURN LEFT INTO N12 TO JOHANNESBURG, TURN LEFT INTO R28, PROCEED PASS RANDFONTEIN INTO MAIN REEF ROAD TO KRUGERSDORP, TURN LEFT INTO MONUMENT ROAD, PROCEED INTO KRUGER STREET, TURN LEFT INTO LUIPAARD MAIN TAXI RANK DROP OFF ONLY AND PROCEED LEFT INTO PRETORIA STREET, PROCEED INTO KRUGERSDORP MAIN TAXI RANK, DROP OFF ONLY, PROCEED AND TURN RIGHT INTO R558, PROCEED INTO ADCOCK ROAD, PROCEED INTO LERATONG HOSPITAL MAIN TAXI RANK DROP AND LOAD,

BACK THE SAME ROUTE

7.1.1.1 CARLETONVILLE MAIN TAXI RANK (Origin), WESTONARIA MAIN TAXI RANK (DAVIES STREET) (Destination) -GPWRDMCUTA0338(10000M1000VO10049942)FROM CARLETONVILLE MAIN TAXI RANK, TURN RIGHT INTO ONYX DRIVE, PROCEED INTO AGATE STREET. TURN RIGHT INTO AGNEW ROAD, TURN LEFT INTO N12, PROCEED AND TURN RIGHT INTO BLIGNAUT LAAN, PROCEED INTO VAN REEBECK STREET, TURN LEFT INTO DAVIE STREET, PROCEED AND ENTER THE WESTONARIA MAIN TAXI RANK,

RETURN THE SAME ROUTE

7.1.1.1 CARLETONVILLE MAIN TAXI RANK (Origin), Tshwane Main Taxi Rank (Bloed Street) (Destination) -GPWRDMCUTA0345(10000M1001EV10049938)FROM CARLETONVILLE MAIN TAXI RANK, TURN RIGHT INTO ONYX DRIVE, TURN LEFT INTO ANNAN ROAD, TURN LEFT INTO STATION STREET, TURN LEFT INTO TARLTON, PROCEED INTO R500 PASS TRAFFIC DEPARTMENT, PASS DE PAN SETTLEMENT, TURN RIGHT INTO N14, TURN RIGHT AT THE T-JUNCTION INTO HEKPOORT/KRUGERSDORP ROAD, TURN LEFT TO REJOIN N14, TURN LEFT AT 4 WAY- STOP AT MULDERSDRIFT GARAGE, DROP OFF ONLY PROCEED AND TURN LEFT INTO CENTURION MAIN TAXI RANK, DROP OFF ONLY, PROCEED INTO R28 AND ENTER BOSMAN STREET TURN RIGHT INTO SOUTHPANSBERG STREET AND ENTER BLOED STREET MAIN TAXI RANK DROP OFF, RETURN: TURN LEFT INTO SCHUBBAT STREET, PROCEED TO R28, PROCEED AND RETURN BACK THE SAME ROUTE

7.1.1.1 CARLETONVILLE MAIN TAXI RANK (Origin), Baragwanath Hospital Main Taxi Rank (old Potchefstroom Road) (Destination) - GPWRDMCUTA0312(10000M10008210049939)FROM CARLETONVILLE MAIN TAXI RANK, TURN RIGHT INTO ONYX DRIVE, PROCEED INTO AGATE STREET, TURN RIGHT INTO AGNEW ROAD, TURN LEFT INTO N12 TO JOHANNESBURG, TURN LEFT INTO R68, TURN RIGHT INTO OLD POTCH RD (SOWETO), PROCEED PASS MOROKA POLICE STATION INTO BARAGWANATH HOSPITAL MAIN TAXI RANK, DROP OFF AND LOAD

AND BACK SAME ROUTE.

7.1.1.1 CARLETONVILLE MAIN TAXI RANK (Origin), Deelkraal Mine Taxi Rank (Deelkraal) (Destination) -GPWRDMCUTA0319(10000M10000700049935)FROM CARLETONVILLE MAIN TAXI RANK, TURN LEFT INTO ONYX DRIVE. PROCEED AND TURN RIGHT INTO N12/ R29, TURN LEFT INTO WELVERDIEND / EANDSRAND DRIVE, PROCEED AND TURN RIGHT INTO DEELKRAAL DRIVE, PROCEED AND TURN LEFT INTO DEELKRAAL VILLAGE, DROP OFF AND PICK UP AND PROCEED INTO DEELKRAAL MINE MAIN TAXI RANK DROP PICKUP

AND BACK SAME ROUTE.

7.1.1.1 CARLETONVILLE MAIN TAXI RANK (Origin), Blyvoor Mine Taxi Rank (Blyvoor Rank) (Destination) -GPWRDMCUTA0305(10000M10000C00049937)FROM CARLETONVILLE MAIN TAXI RANK, TURN LEFT, INTO ONYX DRIVE, PROCEED, TURN LEFT INTO DOLOMITE DRIVE, PROCEED AND TURN RIGHT INTO N12 / R 29, TURN LEFT INTO BLYVOOR DRIVE, TURN LEFT INTO BLYVOOR VILLAGE MAIN TAXI RANK, DROP OFF AND PICKUP, PROCEED TO NEW VILLAGE SETTLEMENT, TURN RIGHT INTO VALHALLA STREET DROP OFF AND PICK UP, PROCEED INTO 40TH AVE, PROCEED AND CURVE INTO 35TH AVENUE, PROCEED INTO NO. 2 AND NO. 3 MINE TAXI RANK DROP OFF PICKUP

AND BACK SAME ROUTE.

7.1.1.1 CARLETONVILLE MAIN TAXI RANK (Origin), HARMONY GOLD MINE TAXI RANK (Destination) -GPWRDMCUTA0337(10000M1001EY00049956)FROM THE CARLETONVILLE MAIN TAXI RANK, TURN LEFT INTO ONYX DRIVE. PROCEED TO CHECKERS, DROP OFF AND LOAD, PROCEED AND TURN RIGHT INTO N12 / R29, PROCEED AND TURN LEFT INTO HARMONEY DRIVE, PROCEED INTO HARMONY MINE NO.1 TAXI RANK, DROP OFF AND PICK UP, RETURN TO HARMONY DRIVE AND PROCEED TO HARMONY MINE NO. 3 TAXI RANK DROP AND PICK UP,

RETURN THE SAME ROUTE

7.1.1.1 CARLETONVILLE MAIN TAXI RANK (Origin), JOHANNESBURG PARK CITY MAIN TAXI RANK (Destination) -GPWRDM(CUTA)0313(10000M1001S010119737)FROM CARLETONVILLE MAIN TAXI RANK)TURN RIGHT INTO ONYX DRIVE, PROCEED INTO AGATE STR, TURN RIGHT INTO AGNEW ROAD, TURN LEFT INTO N12 TO JOHANNESBURG, TURN RIGHT INTO R558, TURN LEFT AND PROCEED ACROSS RAILWAY LINE INTO LENASIA DRIVE, ENTER LENASIA MAIN TAXI RANK DROP OFF AND PROCEED INTO NERVANE DRIVE, TURN RIGHT INTO N12, TURN LEFT INTO SOUTH GATE SHOPPING MALL MAIN TAXI RANK, DROP OFF ONLY, RETURN TO N12, PROCEED AND TURN LEFT INTO RISSIK STREET, PROCEED AND TURN RIGHT INTO DE VILLIERS STR... PROCEED AND TURN LEFT INTO WANDERES STREET, PROCEED AND TURN LEFT INTO PARK CITY MAIN TAXI RANK DROP OFF LOAD

AND BACK SAME ROUTE.

7.1.1.1 KHUTSONG EXTENSION 3 MAIN TAXI RANK (NXUMALO STREET) (Origin), Carletonville Taxi Rank (EXT 7& 9) (Destination) - GPWRDMCUTA0334(10000E1001EW00049954)FROM KHUTSONG MAIN TAXI RANK ON NXUMALO STREET, TURN LEFT INTO NZWANZWA DRIVE, PROCEED AND TURN RIGHT INTO SOMPANE DRIVE, TURN LEFT INTO WELVERDIEND ROAD, PROCEED AND TURN RIGHT INTO R500, PROCEED AND TURN LEFT AFTER THE BRIDGE INTO STATION STREET, PROCEED AND TURN LEFT INTO PAUL KRUGER STREET, TURN RIGHT INTO ONYX DRIVE, TURN RIGHT INTO CORRONATION STREET, TURN LEFT INTO BLOUBERG STREET, DROP OFF AND PICK UP ALL THE WAY

AND RETURN ALONG THE SAME ROUTE

7.1.1.2 KHUTSONG EXTENSION 3 MAIN TAXI RANK (NXUMALO STREET) (Origin), Carletonville Taxi Rank (EXT 7& 9) (Destination) - GPWRDMCUTA0335(10000E1001EW00049955)FROM KHUTSONG MAIN TAXI RANK ON NXUMALO STREET, TURN LEFT INTO NZWANZWA DRIVE, PROCEED AND TURN RIGHT INTO SOMPANE DRIVE, TURN LEFT INTO WELVERDIEND ROAD, PROCEED AND TURN RIGHT INTO R500, PROCEED AND TURN LEFT AFTER THE BRIDGE INTO STATION STREET, PROCEED AND TURN LEFT INTO PAUL KRUGER STREET, TURN RIGHT

12

INTO ONYX DRIVE, TURN RIGHT INTO CORRONATION STREET, TURN LEFT INTO BLOUBERG STREET, DROP OFF, PICK UP ALL THE WAY

ON RETURN DROP OFF AND PICK UP AT CHECKER'S STORE

AND RETURN ALONG THE SAME ROUTE

7.1.1.2 CARLETONVILLE MAIN TAXI RANK (Origin), KHUTSONG EXTENSION 3 MAIN TAXI RANK (NXUMALO STREET) (Destination) - GPWRDMCUTA0303(10000M10000E00049932)FROM CARLETONVILLE MAIN TAXI RANK)TURN RIGHT INTO ONYX DRIVE, PROCEED INTO AGATE STR, TURN RIGHT INTO AGNEW ROAD, TURN LEFT INTO N12 TO JOHANNESBURG, TURN RIGHT INTO R558, TURN LEFT AND PROCEED ACROSS RAILWAY LINE INTO LENASIA DRIVE, ENTER LENASIA MAIN TAXI RANK DROP OFF AND PROCEED INTO NERVANE DRIVE, TURN RIGHT INTO N12, TURN LEFT INTO SOUTH GATE SHOPPING MALL MAIN TAXI RANK, DROP OFF ONLY, RETURN TO N12, PROCEED AND TURN LEFT INTO RISSIK STREET, PROCEED AND TURN RIGHT INTO PARK CITY MAIN TAXI RANK DROP OFF LOAD

AND BACK SAME ROUTE.

1) AOGPGP0110131 2) RJ MATSOSO 6805085554083 8	3) 1131 KHUTSONG SOUTH, KHUTSONG, CARLETONVILLE, 2499 CARLETONVILLE UNITED TAXI ASSOCIATION
4) not available New OL6)	5) 1 x 14 (Seating) Gazette Number: WR30 (18 Apr 2012)

7.1.) Proposed List of Routes

- 7.1.1.) Minibus taxi-type service
- 7.1.1.1. CARLETONVILLE MAIN TAXI RANK (Origin), KHUTSONG EXTENSION 3 MAIN TAXI RANK (NXUMALO STREET) (Destination) - GPWRDMCUTA0303(10000M10000E00049932)FROM CARLETONVILLE MAIN TAXI RANK)TURN RIGHT INTO ONYX DRIVE, PROCEED INTO AGATE STR, TURN RIGHT INTO AGNEW ROAD, TURN LEFT INTO N12 TO JOHANNESBURG, TURN RIGHT INTO R558, TURN LEFT AND PROCEED ACROSS RAILWAY LINE INTO LENASIA DRIVE, ENTER LENASIA MAIN TAXI RANK DROP OFF AND PROCEED INTO NERVANE DRIVE, TURN RIGHT INTO N12, TURN LEFT INTO SOUTH GATE SHOPPING MALL MAIN TAXI RANK, DROP OFF ONLY, RETURN TO N12, PROCEED AND TURN LEFT INTO RISSIK STREET, PROCEED AND TURN RIGHT INTO DE VILLIERS STR... PROCEED AND TURN LEFT INTO WANDERES STREET, PROCEED AND TURN LEFT INTO PARK CITY MAIN TAXI RANK DROP OFF LOAD

AND BACK SAME ROUTE.

7.1.1.2. KHUTSONG EXTENSION 3 MAIN TAXI RANK (NXUMALO STREET) (Origin), Carletonville Taxi Rank (EXT 7& 9) (Destination) - GPWRDMCUTA0334(10000E1001EW00049954)FROM KHUTSONG MAIN TAXI RANK ON NXUMALO STREET, TURN LEFT INTO NZWANZWA DRIVE, PROCEED AND TURN RIGHT INTO SOMPANE DRIVE, TURN LEFT INTO WELVERDIEND ROAD, PROCEED AND TURN RIGHT INTO R500, PROCEED AND TURN LEFT AFTER THE BRIDGE INTO STATION STREET, PROCEED AND TURN LEFT INTO PAUL KRUGER STREET, TURN RIGHT INTO ONYX DRIVE, TURN RIGHT INTO CORRONATION STREET, TURN LEFT INTO BLOUBERG STREET, DROP OFF AND PICK UP ALL THE WAY

AND RETURN ALONG THE SAME ROUTE

7.1.1.3. KHUTSONG EXTENSION 3 MAIN TAXI RANK (NXUMALO STREET) (Origin), Carletonville Taxi Rank (EXT 7& 9) (Destination) - GPWRDMCUTA0335(10000E1001EW00049955)FROM KHUTSONG MAIN TAXI RANK ON NXUMALO STREET, TURN LEFT INTO NZWANZWA DRIVE, PROCEED AND TURN RIGHT INTO SOMPANE DRIVE, TURN LEFT INTO WELVERDIEND ROAD, PROCEED AND TURN RIGHT INTO R500, PROCEED AND TURN LEFT AFTER THE BRIDGE INTO STATION STREET, PROCEED AND TURN LEFT INTO PAUL KRUGER STREET, TURN RIGHT INTO ONYX DRIVE, TURN RIGHT INTO CORRONATION STREET, TURN LEFT INTO BLOUBERG STREET, DROP OFF, PICK UP ALL THE WAY

ON RETURN DROP OFF AND PICK UP AT CHECKER'S STORE

AND RETURN ALONG THE SAME ROUTE

7.1.1.4. CARLETONVILLE MAIN TAXI RANK (Origin), JOHANNESBURG PARK CITY MAIN TAXI RANK (Destination) -GPWRDM(CUTA)0313(10000M1001S010119737)FROM CARLETONVILLE MAIN TAXI RANK)TURN RIGHT INTO ONYX DRIVE, PROCEED INTO AGATE STR, TURN RIGHT INTO AGNEW ROAD, TURN LEFT INTO N12 TO JOHANNESBURG, TURN RIGHT INTO R558, TURN LEFT AND PROCEED ACROSS RAILWAY LINE INTO LENASIA DRIVE, ENTER LENASIA MAIN TAXI RANK DROP OFF AND PROCEED INTO NERVANE DRIVE, TURN RIGHT INTO N12, TURN LEFT INTO SOUTH GATE SHOPPING MALL MAIN TAXI RANK, DROP OFF ONLY, RETURN TO N12, PROCEED AND TURN LEFT INTO RISSIK STREET, PROCEED AND TURN RIGHT INTO DE VILLIERS STR.. PROCEED AND TURN LEFT INTO WANDERES STREET, PROCEED AND TURN LEFT INTO PARK CITY MAIN TAXI RANK DROP OFF LOAD

AND BACK SAME ROUTE.

7.1.1.5. CARLETONVILLE MAIN TAXI RANK (Origin), HARMONY GOLD MINE TAXI RANK (Destination) -GPWRDMCUTA0337(10000M1001EY00049956)FROM THE CARLETONVILLE MAIN TAXI RANK, TURN LEFT INTO ONYX DRIVE. PROCEED TO CHECKERS, DROP OFF AND LOAD, PROCEED AND TURN RIGHT INTO N12 / R29, PROCEED AND TURN LEFT INTO HARMONEY DRIVE, PROCEED INTO HARMONY MINE NO.1 TAXI RANK, DROP OFF AND PICK UP, RETURN TO HARMONY DRIVE AND PROCEED TO HARMONY MINE NO. 3 TAXI RANK DROP AND PICK UP,

RETURN THE SAME ROUTE

7.1.1.6. CARLETONVILLE MAIN TAXI RANK (Origin), Deelkraal Mine Taxi Rank (Deelkraal) (Destination) -GPWRDMCUTA0319(10000M10000700049935)FROM CARLETONVILLE MAIN TAXI RANK, TURN LEFT INTO ONYX DRIVE. PROCEED AND TURN RIGHT INTO N12/ R29, TURN LEFT INTO WELVERDIEND / EANDSRAND DRIVE, PROCEED AND TURN RIGHT INTO DEELKRAAL DRIVE, PROCEED AND TURN LEFT INTO DEELKRAAL VILLAGE, DROP OFF AND PICK UP AND PROCEED INTO DEELKRAAL MINE MAIN TAXI RANK DROP PICKUP

AND BACK SAME ROUTE.

7.1.1.7. CARLETONVILLE MAIN TAXI RANK (Origin), Blyvoor Mine Taxi Rank (Blyvoor Rank) (Destination) -GPWRDMCUTA0305(10000M10000C00049937)FROM CARLETONVILLE MAIN TAXI RANK, TURN LEFT, INTO ONYX DRIVE, PROCEED, TURN LEFT INTO DOLOMITE DRIVE, PROCEED AND TURN RIGHT INTO N12 / R 29, TURN LEFT INTO BLYVOOR DRIVE, TURN LEFT INTO BLYVOOR VILLAGE MAIN TAXI RANK, DROP OFF AND PICKUP, PROCEED TO NEW VILLAGE SETTLEMENT, TURN RIGHT INTO VALHALLA STREET DROP OFF AND PICK UP, PROCEED INTO 40TH AVE, PROCEED AND CURVE INTO 35TH AVENUE, PROCEED INTO NO. 2 AND NO. 3 MINE TAXI RANK DROP OFF PICKUP

AND BACK SAME ROUTE.

7.1.1.8. CARLETONVILLE MAIN TAXI RANK (Origin), Baragwanath Hospital Main Taxi Rank (old Potchefstroom Road) (Destination) - GPWRDMCUTA0312(10000M10008210049939)FROM CARLETONVILLE MAIN TAXI RANK, TURN RIGHT INTO ONYX DRIVE, PROCEED INTO AGATE STREET, TURN RIGHT INTO AGNEW ROAD, TURN LEFT INTO N12 TO JOHANNESBURG, TURN LEFT INTO R68, TURN RIGHT INTO OLD POTCH RD (SOWETO), PROCEED PASS MOROKA POLICE STATION INTO BARAGWANATH HOSPITAL MAIN TAXI RANK, DROP OFF AND LOAD

AND BACK SAME ROUTE.

7.1.1.9. CARLETONVILLE MAIN TAXI RANK (Origin), Tshwane Main Taxi Rank (Bloed Street) (Destination) -GPWRDMCUTA0345(10000M1001EV10049938)FROM CARLETONVILLE MAIN TAXI RANK, TURN RIGHT INTO ONYX DRIVE, TURN LEFT INTO ANNAN ROAD, TURN LEFT INTO STATION STREET, TURN LEFT INTO TARLTON, PROCEED INTO R500 PASS TRAFFIC DEPARTMENT, PASS DE PAN SETTLEMENT, TURN RIGHT INTO N14, TURN RIGHT AT THE T-JUNCTION INTO HEKPOORT/KRUGERSDORP ROAD, TURN LEFT TO REJOIN N14, TURN LEFT AT 4 WAY- STOP AT MULDERSDRIFT GARAGE, DROP OFF ONLY PROCEED AND TURN LEFT INTO CENTURION MAIN TAXI RANK, DROP OFF ONLY, PROCEED INTO R28 AND ENTER BOSMAN STREET TURN RIGHT INTO SOUTHPANSBERG STREET AND ENTER BLOED STREET MAIN TAXI RANK DROP OFF,

RETURN: TURN LEFT INTO SCHUBBAT STREET, PROCEED TO R28, PROCEED AND RETURN BACK THE SAME ROUTE

7.1.1.1 CARLETONVILLE MAIN TAXI RANK (Origin), WESTONARIA MAIN TAXI RANK (DAVIES STREET) (Destination) -GPWRDMCUTA0338(10000M1000VO10049942)FROM CARLETONVILLE MAIN TAXI RANK, TURN RIGHT INTO ONYX DRIVE, PROCEED INTO AGATE STREET. TURN RIGHT INTO AGNEW ROAD, TURN LEFT INTO N12, PROCEED AND TURN RIGHT INTO BLIGNAUT LAAN, PROCEED INTO VAN REEBECK STREET, TURN LEFT INTO DAVIE STREET, PROCEED AND ENTER THE WESTONARIA MAIN TAXI RANK,

RETURN THE SAME ROUTE

7.1.1.1 CARLETONVILLE MAIN TAXI RANK (Origin), Leratong Hospital Main Taxi Rank (Destination) -GPWRDMCUTA0315(10000M1000CO10049941)FROM CARLETONVILLE MAIN TAXI RANK, TURN RIGHT INTO ONYX DRIVE. PROCEED INTO AGATE STREET. TURN RIGHT INTO AGNEW ROAD, TURN LEFT INTO N12 TO JOHANNESBURG, TURN LEFT INTO R28, PROCEED PASS RANDFONTEIN INTO MAIN REEF ROAD TO KRUGERSDORP, TURN LEFT INTO MONUMENT ROAD, PROCEED INTO KRUGER STREET, TURN LEFT INTO LUIPAARD MAIN TAXI RANK DROP OFF ONLY AND PROCEED LEFT INTO PRETORIA STREET, PROCEED INTO KRUGERSDORP MAIN TAXI RANK, DROP OFF ONLY, PROCEED AND TURN RIGHT INTO R558, PROCEED INTO ADCOCK ROAD, PROCEED INTO LERATONG HOSPITAL MAIN TAXI RANK DROP AND LOAD,

BACK THE SAME ROUTE

7.1.1.1 CARLETONVILLE MAIN TAXI RANK (Origin), WELVERDIEND MAIN TAXI RANK (on 10th Avenue) (Destination) -GPWRDMCUTA0304(10000M10000100049945)FROM CARLETONVILLE MAIN TAXI RANK, TURN RIGHT INTO ONYX DRIVE, TURN LEFT INTO ANNAN ROAD, AND TURN LEFT INTO STATION STREET. PROCEED INTO OBERHOLZER MAIN TAXI RANK PICKUP ONLY, AND PROCEED PASS FRIENDLY SUPERMARKET, PROCEED INTO R501, PROCEED PASS WELVERDIEND POLICE STATION, OFFLOAD AND PICK UP, MAKE A U-TURN AT POLICE STATION AND REJOIN R501, TURN LEFT AND CROSS RAIL-LINE INTO 17TH AVENUE, TURN LEFT INTO 10TH AVENUE, TURN RIGHT INTO WELVERDIEND MAIN TAXI RANK AND

RETURN USING SAME ROUTE

7.1.1.1 CARLETONVILLE MAIN TAXI RANK (Origin), COROBRICKOR MAIN TAXI RANK (Destination) -GPWRDMCUTA0328(10000M1001F000049944)FROM CARLETONVILLE MAIN TAXI RANK, TURN RIGHT INTO ONYX DRIVE, PROCEED INTO AGATE STREET. TURN RIGHT INTO AGNEW ROAD, TURN LEFT INTO N12, PROCEED TO CEMENTATION, DROP OFF ONLY, PROCEED AND TURN RIGHT INTO LEEUWPOORT DRIVE, PROCEED TO LEEUWPOORT SQUATERS CAMP, PROCEED TO LEEUWPOORT MAIN TAXI RANK, DROP-PICKUP, AND REJOIN LEEUWPOORT DR. TURN RIGHT INTO N12, TURN LEFT INTO COROBRICKOR MAIN TAXI RANK

AND BACK THE SAME ROUTE

- 7.1.1.1 CARLETONVILLE MAIN TAXI RANK (Origin), WESTDRIEFONTEIN MINE TAXI RANK (Westdriefontein) (Destination) -GPWRDMCUTA0322(10000M10000Q00049947)FROM CARLETONVILLE MAIN TAXI RANK, TURN RIGHT INTO ONYX DRIVE, PROCEED INTO AGATE STREET, TURN RIGHT INTO AGNEW ROAD, TURN LEFT INTO N12, TURN RIGHT INTO PRIVATE ROAD, DROP OFF AT MARRIED COUTERS, PROCEED TO NO. 4 MINE TAXI RANK, DROP OFF AND PICK UP, RETURN THE SAME ROUTE
- 7.1.1.1 CARLETONVILLE MAIN TAXI RANK (Origin), EAST DRIEFONTEIN MINE TAXI RANK (Driefontein) (Destination) -GPWRDMCUTA0321(10000M10000P00049946)FROM CARLETONVILLE MAIN TAXI RANK,TURN RIGHT INTO ONYX DRIVE, PROCEED INTO AGATE STREET, TURN RIGHT INTO AGNEW ROAD, TURN LEFT INTO N12, PROCEED TO CEMENTATION, DROP OFF, PROCEED AND TURN RIGHT INTO LEEUWPOORT DRIVE, TURN RIGHT INTO EAST DRIEFONTEIN MINE TAXI RANK AND

BACK THE SAME ROUTE.

- 7.1.1.1 CARLETONVILLE MAIN TAXI RANK (Origin), Khutsong South Taxi Rank (Khutsong South) (Destination) -GPWRDMCUTA0303A(10000M10000800049949)FROM CARLTONVILLE MAIN TAXI RANK, LOAD, TURN RIGHT INTO ONYX DRIVE, TURN LEFT INTO ANNAN ROAD, PROCEED AND TURN LEFT INTO SOUTH STREET, TURN RIGHT INTO ADA STREET, PROCEED AND TURN RIGHT INTO OBERHOLZER MAIN TAXI RANK, LOAD AND PROCEED PASS TRAFFIC DEPARTMENT AND JOIN R500, TURN LEFT INTO WELVERDIEND ROAD AND PROCEED TO WATERSEDGE GARAGE, DROP OFF, PROCEED TO LIVING GOLD, DROP OFF AND LOAD, PROCEED AND TURN LEFT INTO KHUTSONG SOUTH MAIN TAXI RANK,DROP OFF AND LOAD ALTERNATE TO ROUTE GPWRDMCUTA0303
- 7.1.1.1 CARLETONVILLE MAIN TAXI RANK (Origin), KHUTSONG EXTENSION 3 MAIN TAXI RANK (NXUMALO STREET) (Destination) - GPWRDMCUTA0331(10000M10000E00049948)FROM CARLTONVILLE MAIN TAXI RANK, LOAD, TURN RIGHT INTO ONYX DRIVE, TURN LEFT ANNAN ROAD,TURN LEFT INTO SOUTH STREET, TURN RIGHT INTO ADA STREET, PROCEED AND TURN LEFT INTO WELVERDIEND ROAD, TURN LEFT INTO KHUTSONG SOUTH MAIN TAXI RANK. DROP AND PICK UP, TURN RIGHT INTO SOMPANO STREET, PROCEED AND TURN LEFT INTO MOFOBE STREET, TURN LEFT INTO NXUMALO DRIVE, PROCEED AND TURN RIGHT INTO NZWANZWA DRIVE, TURN LEFT INTO NXUMALO DRIVE, PROCEED INTO KHUTSONG MAIN TAXI RANK ON NXUMALO STREET, DROP OFF AND LOAD,

RETURN THE SAME ROUTE

- 7.1.1.1 CARLETONVILLE MAIN TAXI RANK (Origin), DEPAN FARMS AND BRANDVLEI FARMS (Destination) -GPWRDMCUTA0329(10000M1001F100049951)FROM CARLTONVILLE MAIN TAXI RANK, TURN RIGHT ONXY DRIVE, TURN RIGHT INTO ANNAN ROAD, PROCEED INTO STATION STREET, TURN LEFT INTO VAN ZYL STREET, LOAD, TURN LEFT INTO ADA ROAD, PROCEED INTO R500, PROCEED TO DEPAN FARMS, DROP OFF AND LOAD, PROCEED PASS FOURWAY STOP, TURN RIGHT INTO KRUGERSDORP ROAD, PROCEED TO BRANDTVLEI, DROP OFF AND PICK UP AT BRANDTVLEI GARAGE, MAKE A U-TURN AND RETURN BACK THE SAME ROUTE
- 7.1.1.1 CARLETONVILLE MAIN TAXI RANK (Origin), MPONENG MINE TAXI RANK (Western Deep levels South) (Destination) -GPWRDMCUTA0324(10000M1001EZ00049950)FROM CARLTONVILLE MAIN TAXI RANK, TURN RIGHT INTO ONYX DRIVE, TURN RIGHT INTO ANNAN ROAD, PROCEED INTO R500, PROCEED TO WALMASERU SETTLEMENT,

15

DROP OFF AND PICK UP, TURN RIGHT INTO PRIVATE ROAD AND PROCEED TO MPONENG MINE TAXI RANK AND

RETURN THE SAME ROUTE

7.1.1.2 KHUTSONG EXTENSION 3 MAIN TAXI RANK (NXUMALO STREET) (Origin), WELVERDIEND MAIN TAXI RANK (on 10th Avenue) (Destination) - GPWRDMCUTA0336(10000E10000100049953)FROM KHUTSONG MAIN TAXI RANK ON NXUMALO STREET, TURN LEFT INTO NZWANZWA DRIVE, PROCEED AND TURN RIGHT INTO SOMPANE DRIVE, PROCEED AND TURN RIGHT INTO WEVERDIEND ROAD, DROP OFF AND LOAD, PROCEED AND TURN LEFT INTO SEVENTEETH AVENUE, TURN RIGHT INTO TENTH AVENUE, PROCEED AND ENTER THE WELVERDIEND MAIN TAXI RANK ON 10TH AVENUE,

RETURN BACK THE SAME ROUTE

7.1.1.2 CARLETONVILLE MAIN TAXI RANK (Origin), NEW INDUSTRIAL (HAWLAGE STREET TAXI RANK) (Destination) -GPWRDMCUTA0333(10000M1001EX00049952)FROM CARLTONVILLE MAIN TAXI RANK, TURN RIGHT INTO ONYX DRIVE, PROCEED INTO ARGATE STREET, TURN RIGHT INTO AGNEW ROAD, PROCEED ACROSS RAILWAY LINE, TURN LEFT INTO HAWLAGE STREET, PROCEED AND ENTER INTO INDUSTRIA AREA HAWLAGE STREET TAXI RANK,

> 3) 604 SWAZI SEC, KHUTSONG, CARLETONVILLE, 2499 CARLETONVILLE UNITED TAXI ASSOCIATION

Gazette Number: WR30 (18 Apr 2012)

RETURN THE SAME ROUTE

1) AOGPGP0110160 2) PM MADUNA 6210115641085

3

- 4) not available New OL
- 6)

7.1.) Proposed List of Routes

- 7.1.1.) Minibus taxi-type service
- 7.1.1.1. CARLETONVILLE MAIN TAXI RANK (Origin), NEW INDUSTRIAL (HAWLAGE STREET TAXI RANK) (Destination) -GPWRDMCUTA0333(10000M1001EX00049952)FROM CARLTONVILLE MAIN TAXI RANK, TURN RIGHT INTO ONYX DRIVE, PROCEED INTO ARGATE STREET, TURN RIGHT INTO AGNEW ROAD, PROCEED ACROSS RAILWAY LINE, TURN LEFT INTO HAWLAGE STREET, PROCEED AND ENTER INTO INDUSTRIA AREA HAWLAGE STREET TAXI RANK,

5) 1 x 13 (Seating)

RETURN THE SAME ROUTE

7.1.1.2. KHUTSONG EXTENSION 3 MAIN TAXI RANK (NXUMALO STREET) (Origin), WELVERDIEND MAIN TAXI RANK (on 10th Avenue) (Destination) - GPWRDMCUTA0336(10000E10000100049953)FROM KHUTSONG MAIN TAXI RANK ON NXUMALO STREET, TURN LEFT INTO NZWANZWA DRIVE, PROCEED AND TURN RIGHT INTO SOMPANE DRIVE, PROCEED AND TURN RIGHT INTO WEVERDIEND ROAD, DROP OFF AND LOAD, PROCEED AND TURN LEFT INTO SEVENTEETH AVENUE, TURN RIGHT INTO TENTH AVENUE, PROCEED AND ENTER THE WELVERDIEND MAIN TAXI RANK ON 10TH AVENUE,

RETURN BACK THE SAME ROUTE

7.1.1.3. CARLETONVILLE MAIN TAXI RANK (Origin), MPONENG MINE TAXI RANK (Western Deep levels South) (Destination) -GPWRDMCUTA0324(10000M1001EZ00049950)FROM CARLTONVILLE MAIN TAXI RANK, TURN RIGHT INTO ONYX DRIVE, TURN RIGHT INTO ANNAN ROAD, PROCEED INTO R500, PROCEED TO WALMASERU SETTLEMENT, DROP OFF AND PICK UP, TURN RIGHT INTO PRIVATE ROAD AND PROCEED TO MPONENG MINE TAXI RANK AND

RETURN THE SAME ROUTE

- 7.1.1.4. CARLETONVILLE MAIN TAXI RANK (Origin), DEPAN FARMS AND BRANDVLEI FARMS (Destination) -GPWRDMCUTA0329(10000M1001F100049951)FROM CARLTONVILLE MAIN TAXI RANK, TURN RIGHT ONXY DRIVE, TURN RIGHT INTO ANNAN ROAD, PROCEED INTO STATION STREET, TURN LEFT INTO VAN ZYL STREET, LOAD, TURN LEFT INTO ADA ROAD, PROCEED INTO R500, PROCEED TO DEPAN FARMS, DROP OFF AND LOAD, PROCEED PASS FOURWAY STOP, TURN RIGHT INTO KRUGERSDORP ROAD, PROCEED TO BRANDTVLEI, DROP OFF AND PICK UP AT BRANDTVLEI GARAGE, MAKE A U-TURN AND RETURN BACK THE SAME ROUTE
- 7.1.1.5. CARLETONVILLE MAIN TAXI RANK (Origin), Khutsong South Taxi Rank (Khutsong South) (Destination) -GPWRDMCUTA0303A(10000M10000800049949)FROM CARLTONVILLE MAIN TAXI RANK, LOAD, TURN RIGHT

INTO ONYX DRIVE, TURN LEFT INTO ANNAN ROAD, PROCEED AND TURN LEFT INTO SOUTH STREET, TURN RIGHT INTO ADA STREET, PROCEED AND TURN RIGHT INTO OBERHOLZER MAIN TAXI RANK, LOAD AND PROCEED PASS TRAFFIC DEPARTMENT AND JOIN R500, TURN LEFT INTO WELVERDIEND ROAD AND PROCEED TO WATERSEDGE GARAGE, DROP OFF, PROCEED TO LIVING GOLD, DROP OFF AND LOAD, PROCEED AND TURN LEFT INTO KHUTSONG SOUTH MAIN TAXI RANK,DROP OFF AND LOAD ALTERNATE TO ROUTE GPWRDMCUTA0303

7.1.1.6. CARLETONVILLE MAIN TAXI RANK (Origin), EAST DRIEFONTEIN MINE TAXI RANK (Driefontein) (Destination) -GPWRDMCUTA0321(10000M10000P00049946)FROM CARLETONVILLE MAIN TAXI RANK, TURN RIGHT INTO ONYX DRIVE, PROCEED INTO AGATE STREET, TURN RIGHT INTO AGNEW ROAD, TURN LEFT INTO N12, PROCEED TO CEMENTATION, DROP OFF, PROCEED AND TURN RIGHT INTO LEEUWPOORT DRIVE, TURN RIGHT INTO EAST DRIEFONTEIN MINE TAXI RANK AND

BACK THE SAME ROUTE.

7.1.1.7. CARLETONVILLE MAIN TAXI RANK (Origin), WELVERDIEND MAIN TAXI RANK (on 10th Avenue) (Destination) -GPWRDMCUTA0304(10000M10000100049945)FROM CARLETONVILLE MAIN TAXI RANK, TURN RIGHT INTO ONYX DRIVE, TURN LEFT INTO ANNAN ROAD, AND TURN LEFT INTO STATION STREET. PROCEED INTO OBERHOLZER MAIN TAXI RANK PICKUP ONLY, AND PROCEED PASS FRIENDLY SUPERMARKET, PROCEED INTO R501, PROCEED PASS WELVERDIEND POLICE STATION, OFFLOAD AND PICK UP, MAKE A U-TURN AT POLICE STATION AND REJOIN R501, TURN LEFT AND CROSS RAIL-LINE INTO 17TH AVENUE, TURN LEFT INTO 10TH AVENUE, TURN RIGHT INTO WELVERDIEND MAIN TAXI RANK AND

RETURN USING SAME ROUTE

- 7.1.1.8. CARLETONVILLE MAIN TAXI RANK (Origin), WESTDRIEFONTEIN MINE TAXI RANK (Westdriefontein) (Destination) -GPWRDMCUTA0322(10000M10000Q00049947)FROM CARLETONVILLE MAIN TAXI RANK, TURN RIGHT INTO ONYX DRIVE, PROCEED INTO AGATE STREET, TURN RIGHT INTO AGNEW ROAD, TURN LEFT INTO N12, TURN RIGHT INTO PRIVATE ROAD, DROP OFF AT MARRIED COUTERS, PROCEED TO NO. 4 MINE TAXI RANK, DROP OFF AND PICK UP, RETURN THE SAME ROUTE
- 7.1.1.9. CARLETONVILLE MAIN TAXI RANK (Origin), KHUTSONG EXTENSION 3 MAIN TAXI RANK (NXUMALO STREET) (Destination) - GPWRDMCUTA0331(10000M10000E00049948)FROM CARLTONVILLE MAIN TAXI RANK, LOAD, TURN RIGHT INTO ONYX DRIVE, TURN LEFT ANNAN ROAD,TURN LEFT INTO SOUTH STREET, TURN RIGHT INTO ADA STREET, PROCEED AND TURN LEFT INTO WELVERDIEND ROAD, TURN LEFT INTO KHUTSONG SOUTH MAIN TAXI RANK. DROP AND PICK UP, TURN RIGHT INTO SOMPANO STREET, PROCEED AND TURN LEFT INTO MOFOBE STREET, TURN LEFT INTO NXUMALO DRIVE, PROCEED AND TURN RIGHT INTO NZWANZWA DRIVE, TURN LEFT INTO NXUMALO DRIVE, PROCEED INTO KHUTSONG MAIN TAXI RANK ON NXUMALO STREET, DROP OFF AND LOAD,

RETURN THE SAME ROUTE

7.1.1.1 CARLETONVILLE MAIN TAXI RANK (Origin), COROBRICKOR MAIN TAXI RANK (Destination) -GPWRDMCUTA0328(10000M1001F000049944)FROM CARLETONVILLE MAIN TAXI RANK, TURN RIGHT INTO ONYX DRIVE, PROCEED INTO AGATE STREET. TURN RIGHT INTO AGNEW ROAD, TURN LEFT INTO N12, PROCEED TO CEMENTATION, DROP OFF ONLY, PROCEED AND TURN RIGHT INTO LEEUWPOORT DRIVE, PROCEED TO LEEUWPOORT SQUATERS CAMP, PROCEED TO LEEUWPOORT MAIN TAXI RANK, DROP-PICKUP, AND REJOIN LEEUWPOORT DR. TURN RIGHT INTO N12, TURN LEFT INTO COROBRICKOR MAIN TAXI RANK

AND BACK THE SAME ROUTE

7.1.1.1 CARLETONVILLE MAIN TAXI RANK (Origin), Leratong Hospital Main Taxi Rank (Destination) -GPWRDMCUTA0315(10000M1000CO10049941)FROM CARLETONVILLE MAIN TAXI RANK, TURN RIGHT INTO ONYX DRIVE. PROCEED INTO AGATE STREET. TURN RIGHT INTO AGNEW ROAD, TURN LEFT INTO N12 TO JOHANNESBURG, TURN LEFT INTO R28, PROCEED PASS RANDFONTEIN INTO MAIN REEF ROAD TO KRUGERSDORP, TURN LEFT INTO MONUMENT ROAD, PROCEED INTO KRUGER STREET, TURN LEFT INTO LUIPAARD MAIN TAXI RANK DROP OFF ONLY AND PROCEED LEFT INTO PRETORIA STREET, PROCEED INTO KRUGERSDORP MAIN TAXI RANK, DROP OFF ONLY, PROCEED AND TURN RIGHT INTO R558, PROCEED INTO KRUGERSDORP MAIN TAXI RANK, DROP OFF ONLY AND PROCEED AND TURN RIGHT INTO R558, PROCEED INTO ADCOCK ROAD, PROCEED INTO LERATONG HOSPITAL MAIN TAXI RANK DROP AND LOAD,

BACK THE SAME ROUTE

7.1.1.1 CARLETONVILLE MAIN TAXI RANK (Origin), WESTONARIA MAIN TAXI RANK (DAVIES STREET) (Destination) -GPWRDMCUTA0338(10000M1000VO10049942)FROM CARLETONVILLE MAIN TAXI RANK, TURN RIGHT INTO ONYX DRIVE, PROCEED INTO AGATE STREET. TURN RIGHT INTO AGNEW ROAD, TURN LEFT INTO N12, PROCEED AND TURN RIGHT INTO BLIGNAUT LAAN, PROCEED INTO VAN REEBECK STREET, TURN LEFT INTO DAVIE STREET, PROCEED AND ENTER THE WESTONARIA MAIN TAXI RANK,

RETURN THE SAME ROUTE

7.1.1.1 CARLETONVILLE MAIN TAXI RANK (Origin), Baragwanath Hospital Main Taxi Rank (old Potchefstroom Road) (Destination) - GPWRDMCUTA0312(10000M10008210049939)FROM CARLETONVILLE MAIN TAXI RANK, TURN RIGHT INTO ONYX DRIVE, PROCEED INTO AGATE STREET, TURN RIGHT INTO AGNEW ROAD, TURN LEFT INTO N12 TO JOHANNESBURG, TURN LEFT INTO R68, TURN RIGHT INTO OLD POTCH RD (SOWETO), PROCEED PASS MOROKA POLICE STATION INTO BARAGWANATH HOSPITAL MAIN TAXI RANK, DROP OFF AND LOAD

AND BACK SAME ROUTE.

7.1.1.1 CARLETONVILLE MAIN TAXI RANK (Origin), Blyvoor Mine Taxi Rank (Blyvoor Rank) (Destination) -GPWRDMCUTA0305(10000M10000C00049937)FROM CARLETONVILLE MAIN TAXI RANK, TURN LEFT, INTO ONYX DRIVE, PROCEED, TURN LEFT INTO DOLOMITE DRIVE, PROCEED AND TURN RIGHT INTO N12 / R 29, TURN LEFT INTO BLYVOOR DRIVE, TURN LEFT INTO BLYVOOR VILLAGE MAIN TAXI RANK, DROP OFF AND PICKUP, PROCEED TO NEW VILLAGE SETTLEMENT, TURN RIGHT INTO VALHALLA STREET DROP OFF AND PICK UP, PROCEED INTO 40TH AVE, PROCEED AND CURVE INTO 35TH AVENUE, PROCEED INTO NO. 2 AND NO. 3 MINE TAXI RANK DROP OFF PICKUP

AND BACK SAME ROUTE.

7.1.1.1 CARLETONVILLE MAIN TAXI RANK (Origin), Tshwane Main Taxi Rank (Bloed Street) (Destination) -GPWRDMCUTA0345(10000M1001EV10049938)FROM CARLETONVILLE MAIN TAXI RANK, TURN RIGHT INTO ONYX DRIVE, TURN LEFT INTO ANNAN ROAD, TURN LEFT INTO STATION STREET, TURN LEFT INTO TARLTON, PROCEED INTO R500 PASS TRAFFIC DEPARTMENT, PASS DE PAN SETTLEMENT, TURN RIGHT INTO N14, TURN RIGHT AT THE T-JUNCTION INTO HEKPOORT/KRUGERSDORP ROAD, TURN LEFT TO REJOIN N14, TURN LEFT AT 4 WAY- STOP AT MULDERSDRIFT GARAGE, DROP OFF ONLY PROCEED AND TURN LEFT INTO CENTURION MAIN TAXI RANK, DROP OFF ONLY, PROCEED INTO R28 AND ENTER BOSMAN STREET TURN RIGHT INTO SOUTHPANSBERG STREET AND ENTER BLOED STREET MAIN TAXI RANK DROP OFF,

RETURN: TURN LEFT INTO SCHUBBAT STREET, PROCEED TO R28, PROCEED AND RETURN BACK THE SAME ROUTE

7.1.1.1 CARLETONVILLE MAIN TAXI RANK (Origin), Deelkraal Mine Taxi Rank (Deelkraal) (Destination) -GPWRDMCUTA0319(10000M10000700049935)FROM CARLETONVILLE MAIN TAXI RANK, TURN LEFT INTO ONYX DRIVE. PROCEED AND TURN RIGHT INTO N12/ R29, TURN LEFT INTO WELVERDIEND / EANDSRAND DRIVE, PROCEED AND TURN RIGHT INTO DEELKRAAL DRIVE, PROCEED AND TURN LEFT INTO DEELKRAAL VILLAGE, DROP OFF AND PICK UP AND PROCEED INTO DEELKRAAL MINE MAIN TAXI RANK DROP PICKUP

AND BACK SAME ROUTE.

7.1.1.1 CARLETONVILLE MAIN TAXI RANK (Origin), KHUTSONG EXTENSION 3 MAIN TAXI RANK (NXUMALO STREET) (Destination) - GPWRDMCUTA0303(10000M10000E00049932)FROM CARLETONVILLE MAIN TAXI RANK)TURN RIGHT INTO ONYX DRIVE, PROCEED INTO AGATE STR, TURN RIGHT INTO AGNEW ROAD, TURN LEFT INTO N12 TO JOHANNESBURG, TURN RIGHT INTO R558, TURN LEFT AND PROCEED ACROSS RAILWAY LINE INTO LENASIA DRIVE, ENTER LENASIA MAIN TAXI RANK DROP OFF AND PROCEED INTO NERVANE DRIVE, TURN RIGHT INTO N12, TURN LEFT INTO SOUTH GATE SHOPPING MALL MAIN TAXI RANK, DROP OFF ONLY, RETURN TO N12, PROCEED AND TURN LEFT INTO RISSIK STREET, PROCEED AND TURN RIGHT INTO DE VILLIERS STR... PROCEED AND TURN LEFT INTO WANDERES STREET, PROCEED AND TURN LEFT INTO PARK CITY MAIN TAXI RANK DROP OFF LOAD

AND BACK SAME ROUTE.

7.1.1.1 CARLETONVILLE MAIN TAXI RANK (Origin), JOHANNESBURG PARK CITY MAIN TAXI RANK (Destination) -GPWRDM(CUTA)0313(10000M1001S010119737)FROM CARLETONVILLE MAIN TAXI RANK)TURN RIGHT INTO ONYX DRIVE, PROCEED INTO AGATE STR, TURN RIGHT INTO AGNEW ROAD, TURN LEFT INTO N12 TO JOHANNESBURG, TURN RIGHT INTO R558, TURN LEFT AND PROCEED ACROSS RAILWAY LINE INTO LENASIA DRIVE, ENTER LENASIA MAIN TAXI RANK DROP OFF AND PROCEED INTO NERVANE DRIVE, TURN RIGHT INTO N12, TURN LEFT INTO SOUTH GATE SHOPPING MALL MAIN TAXI RANK, DROP OFF ONLY, RETURN TO N12, PROCEED AND TURN LEFT INTO RISSIK STREET, PROCEED AND TURN RIGHT INTO DE VILLIERS STR.. PROCEED AND TURN LEFT INTO WANDERES STREET, PROCEED AND TURN LEFT INTO PARK CITY MAIN TAXI RANK DROP OFF LOAD

AND BACK SAME ROUTE.

7.1.1.1 KHUTSONG EXTENSION 3 MAIN TAXI RANK (NXUMALO STREET) (Origin), Carletonville Taxi Rank (EXT 7& 9) (Destination) - GPWRDMCUTA0335(10000E1001EW00049955)FROM KHUTSONG MAIN TAXI RANK ON NXUMALO STREET, TURN LEFT INTO NZWANZWA DRIVE, PROCEED AND TURN RIGHT INTO SOMPANE DRIVE, TURN LEFT INTO WELVERDIEND ROAD, PROCEED AND TURN RIGHT INTO R500, PROCEED AND TURN LEFT AFTER

18

THE BRIDGE INTO STATION STREET, PROCEED AND TURN LEFT INTO PAUL KRUGER STREET, TURN RIGHT INTO ONYX DRIVE, TURN RIGHT INTO CORRONATION STREET, TURN LEFT INTO BLOUBERG STREET, DROP OFF, PICK UP ALL THE WAY

ON RETURN DROP OFF AND PICK UP AT CHECKER'S STORE

AND RETURN ALONG THE SAME ROUTE

7.1.1.2 CARLETONVILLE MAIN TAXI RANK (Origin), HARMONY GOLD MINE TAXI RANK (Destination) -GPWRDMCUTA0337(10000M1001EY00049956)FROM THE CARLETONVILLE MAIN TAXI RANK, TURN LEFT INTO ONYX DRIVE. PROCEED TO CHECKERS, DROP OFF AND LOAD, PROCEED AND TURN RIGHT INTO N12 / R29, PROCEED AND TURN LEFT INTO HARMONEY DRIVE, PROCEED INTO HARMONY MINE NO.1 TAXI RANK, DROP OFF AND PICK UP, RETURN TO HARMONY DRIVE AND PROCEED TO HARMONY MINE NO. 3 TAXI RANK DROP AND PICK UP,

RETURN THE SAME ROUTE

7.1.1.2 KHUTSONG EXTENSION 3 MAIN TAXI RANK (NXUMALO STREET) (Origin), Carletonville Taxi Rank (EXT 7& 9) (Destination) - GPWRDMCUTA0334(10000E1001EW00049954)FROM KHUTSONG MAIN TAXI RANK ON NXUMALO STREET, TURN LEFT INTO NZWANZWA DRIVE, PROCEED AND TURN RIGHT INTO SOMPANE DRIVE, TURN LEFT INTO WELVERDIEND ROAD, PROCEED AND TURN RIGHT INTO R500, PROCEED AND TURN LEFT AFTER THE BRIDGE INTO STATION STREET, PROCEED AND TURN LEFT INTO PAUL KRUGER STREET, TURN RIGHT INTO ONYX DRIVE, TURN RIGHT INTO CORRONATION STREET, TURN LEFT INTO BLOUBERG STREET, DROP OFF AND PICK UP ALL THE WAY

AND RETURN ALONG THE SAME ROUTE

- 1) AOGPGP0110131 2) RJ MATSOSO 6805085554083
- 3) 1131 KHUTSONG SOUTH, KHUTSONG, CARLETONVILLE, 2499 CARLETONVILLE UNITED TAXI ASSOCIATION
 5) 1 x 14 (Seating)

Gazette Number: WR30 (18 Apr 2012)

- 4) not available New OL
- 6)
- 7.1.) Proposed List of Routes
- 7.1.1.) Minibus taxi-type service
- 7.1.1.1. CARLETONVILLE MAIN TAXI RANK (Origin), KHUTSONG EXTENSION 3 MAIN TAXI RANK (NXUMALO STREET) (Destination) - GPWRDMCUTA0303(10000M10000E00049932)FROM CARLETONVILLE MAIN TAXI RANK)TURN RIGHT INTO ONYX DRIVE, PROCEED INTO AGATE STR, TURN RIGHT INTO AGNEW ROAD, TURN LEFT INTO N12 TO JOHANNESBURG, TURN RIGHT INTO R558, TURN LEFT AND PROCEED ACROSS RAILWAY LINE INTO LENASIA DRIVE, ENTER LENASIA MAIN TAXI RANK DROP OFF AND PROCEED INTO NERVANE DRIVE, TURN RIGHT INTO N12, TURN LEFT INTO SOUTH GATE SHOPPING MALL MAIN TAXI RANK, DROP OFF ONLY, RETURN TO N12, PROCEED AND TURN LEFT INTO RISSIK STREET, PROCEED AND TURN RIGHT INTO DE VILLIERS STR.. PROCEED AND TURN LEFT INTO WANDERES STREET, PROCEED AND TURN LEFT INTO PARK CITY MAIN TAXI RANK DROP OFF LOAD

AND BACK SAME ROUTE.

7.1.1.2. CARLETONVILLE MAIN TAXI RANK (Origin), Deelkraal Mine Taxi Rank (Deelkraal) (Destination) -GPWRDMCUTA0319(10000M10000700049935)FROM CARLETONVILLE MAIN TAXI RANK, TURN LEFT INTO ONYX DRIVE. PROCEED AND TURN RIGHT INTO N12/ R29, TURN LEFT INTO WELVERDIEND / EANDSRAND DRIVE, PROCEED AND TURN RIGHT INTO DEELKRAAL DRIVE, PROCEED AND TURN LEFT INTO DEELKRAAL VILLAGE, DROP OFF AND PICK UP AND PROCEED INTO DEELKRAAL MINE MAIN TAXI RANK DROP PICKUP

AND BACK SAME ROUTE.

7.1.1.3. CARLETONVILLE MAIN TAXI RANK (Origin), Blyvoor Mine Taxi Rank (Blyvoor Rank) (Destination) -GPWRDMCUTA0305(10000M10000C00049937)FROM CARLETONVILLE MAIN TAXI RANK, TURN LEFT, INTO ONYX DRIVE, PROCEED, TURN LEFT INTO DOLOMITE DRIVE, PROCEED AND TURN RIGHT INTO N12 / R 29, TURN LEFT INTO BLYVOOR DRIVE, TURN LEFT INTO BLYVOOR VILLAGE MAIN TAXI RANK, DROP OFF AND PICKUP, PROCEED TO NEW VILLAGE SETTLEMENT, TURN RIGHT INTO VALHALLA STREET DROP OFF AND PICKUP, PROCEED INTO 40TH AVE, PROCEED AND CURVE INTO 35TH AVENUE, PROCEED INTO NO. 2 AND NO. 3 MINE TAXI RANK DROP OFF PICKUP

AND BACK SAME ROUTE.

7.1.1.4. CARLETONVILLE MAIN TAXI RANK (Origin), Tshwane Main Taxi Rank (Bloed Street) (Destination) -GPWRDMCUTA0345(10000M1001EV10049938)FROM CARLETONVILLE MAIN TAXI RANK, TURN RIGHT INTO ONYX DRIVE, TURN LEFT INTO ANNAN ROAD, TURN LEFT INTO STATION STREET, TURN LEFT INTO TARLTON, PROCEED INTO R500 PASS TRAFFIC DEPARTMENT, PASS DE PAN SETTLEMENT, TURN RIGHT INTO N14, TURN RIGHT AT THE T-JUNCTION INTO HEKPOORT/KRUGERSDORP ROAD, TURN LEFT TO REJOIN N14, TURN LEFT AT 4 WAY- STOP AT MULDERSDRIFT GARAGE, DROP OFF ONLY PROCEED AND TURN LEFT INTO CENTURION MAIN TAXI RANK, DROP OFF ONLY, PROCEED INTO R28 AND ENTER BOSMAN STREET TURN RIGHT INTO SOUTHPANSBERG STREET AND ENTER BLOED STREET MAIN TAXI RANK DROP OFF,

RETURN: TURN LEFT INTO SCHUBBAT STREET, PROCEED TO R28, PROCEED AND RETURN BACK THE SAME ROUTE

7.1.1.5. CARLETONVILLE MAIN TAXI RANK (Origin), Baragwanath Hospital Main Taxi Rank (old Potchefstroom Road) (Destination) - GPWRDMCUTA0312(10000M10008210049939)FROM CARLETONVILLE MAIN TAXI RANK, TURN RIGHT INTO ONYX DRIVE, PROCEED INTO AGATE STREET, TURN RIGHT INTO AGNEW ROAD, TURN LEFT INTO N12 TO JOHANNESBURG, TURN LEFT INTO R68, TURN RIGHT INTO OLD POTCH RD (SOWETO), PROCEED PASS MOROKA POLICE STATION INTO BARAGWANATH HOSPITAL MAIN TAXI RANK, DROP OFF AND LOAD

AND BACK SAME ROUTE.

7.1.1.6. CARLETONVILLE MAIN TAXI RANK (Origin), Leratong Hospital Main Taxi Rank (Destination) -GPWRDMCUTA0315(10000M1000CO10049941)FROM CARLETONVILLE MAIN TAXI RANK, TURN RIGHT INTO ONYX DRIVE. PROCEED INTO AGATE STREET. TURN RIGHT INTO AGNEW ROAD, TURN LEFT INTO N12 TO JOHANNESBURG, TURN LEFT INTO R28, PROCEED PASS RANDFONTEIN INTO MAIN REEF ROAD TO KRUGERSDORP, TURN LEFT INTO MONUMENT ROAD, PROCEED INTO KRUGER STREET, TURN LEFT INTO LUIPAARD MAIN TAXI RANK DROP OFF ONLY AND PROCEED LEFT INTO RETORIA STREET, PROCEED INTO KRUGERSDORP MAIN TAXI RANK, DROP OFF ONLY, PROCEED AND TURN RIGHT INTO R558, PROCEED INTO ADCOCK ROAD, PROCEED INTO LERATONG HOSPITAL MAIN TAXI RANK DROP AND LOAD,

BACK THE SAME ROUTE

7.1.1.7. CARLETONVILLE MAIN TAXI RANK (Origin), WESTONARIA MAIN TAXI RANK (DAVIES STREET) (Destination) -GPWRDMCUTA0338(10000M1000VO10049942)FROM CARLETONVILLE MAIN TAXI RANK, TURN RIGHT INTO ONYX DRIVE, PROCEED INTO AGATE STREET. TURN RIGHT INTO AGNEW ROAD, TURN LEFT INTO N12, PROCEED AND TURN RIGHT INTO BLIGNAUT LAAN, PROCEED INTO VAN REEBECK STREET, TURN LEFT INTO DAVIE STREET, PROCEED AND ENTER THE WESTONARIA MAIN TAXI RANK,

RETURN THE SAME ROUTE

7.1.1.8. CARLETONVILLE MAIN TAXI RANK (Origin), COROBRICKOR MAIN TAXI RANK (Destination) -GPWRDMCUTA0328(10000M1001F000049944)FROM CARLETONVILLE MAIN TAXI RANK, TURN RIGHT INTO ONYX DRIVE, PROCEED INTO AGATE STREET. TURN RIGHT INTO AGNEW ROAD, TURN LEFT INTO N12, PROCEED TO CEMENTATION, DROP OFF ONLY, PROCEED AND TURN RIGHT INTO LEEUWPOORT DRIVE, PROCEED TO LEEUWPOORT SQUATERS CAMP, PROCEED TO LEEUWPOORT MAIN TAXI RANK, DROP-PICKUP, AND REJOIN LEEUWPOORT DR. TURN RIGHT INTO N12, TURN LEFT INTO COROBRICKOR MAIN TAXI RANK

AND BACK THE SAME ROUTE

7.1.1.9. CARLETONVILLE MAIN TAXI RANK (Origin), WELVERDIEND MAIN TAXI RANK (on 10th Avenue) (Destination) -GPWRDMCUTA0304(10000M10000100049945)FROM CARLETONVILLE MAIN TAXI RANK, TURN RIGHT INTO ONYX DRIVE, TURN LEFT INTO ANNAN ROAD, AND TURN LEFT INTO STATION STREET. PROCEED INTO OBERHOLZER MAIN TAXI RANK PICKUP ONLY, AND PROCEED PASS FRIENDLY SUPERMARKET, PROCEED INTO R501, PROCEED PASS WELVERDIEND POLICE STATION, OFFLOAD AND PICK UP, MAKE A U-TURN AT POLICE STATION AND REJOIN R501, TURN LEFT AND CROSS RAIL-LINE INTO 17TH AVENUE, TURN LEFT INTO 10TH AVENUE, TURN RIGHT INTO WELVERDIEND MAIN TAXI RANK AND

RETURN USING SAME ROUTE

7.1.1.1 CARLETONVILLE MAIN TAXI RANK (Origin), EAST DRIEFONTEIN MINE TAXI RANK (Driefontein) (Destination) -GPWRDMCUTA0321(10000M10000P00049946)FROM CARLETONVILLE MAIN TAXI RANK, TURN RIGHT INTO ONYX DRIVE, PROCEED INTO AGATE STREET, TURN RIGHT INTO AGNEW ROAD, TURN LEFT INTO N12, PROCEED TO CEMENTATION, DROP OFF, PROCEED AND TURN RIGHT INTO LEEUWPOORT DRIVE, TURN RIGHT INTO EAST DRIEFONTEIN MINE TAXI RANK AND

BACK THE SAME ROUTE.

- 7.1.1.1 CARLETONVILLE MAIN TAXI RANK (Origin), WESTDRIEFONTEIN MINE TAXI RANK (Westdriefontein) (Destination) -GPWRDMCUTA0322(10000M10000Q00049947)FROM CARLETONVILLE MAIN TAXI RANK, TURN RIGHT INTO ONYX DRIVE, PROCEED INTO AGATE STREET, TURN RIGHT INTO AGNEW ROAD, TURN LEFT INTO N12, TURN RIGHT INTO PRIVATE ROAD, DROP OFF AT MARRIED COUTERS, PROCEED TO NO. 4 MINE TAXI RANK, DROP OFF AND PICK UP, RETURN THE SAME ROUTE
- 7.1.1.1 CARLETONVILLE MAIN TAXI RANK (Origin), KHUTSONG EXTENSION 3 MAIN TAXI RANK (NXUMALO STREET) (Destination) - GPWRDMCUTA0331(10000M10000E00049948)FROM CARLTONVILLE MAIN TAXI RANK, LOAD, TURN RIGHT INTO ONYX DRIVE, TURN LEFT ANNAN ROAD,TURN LEFT INTO SOUTH STREET, TURN RIGHT INTO ADA STREET, PROCEED AND TURN LEFT INTO WELVERDIEND ROAD, TURN LEFT INTO KHUTSONG SOUTH MAIN TAXI RANK. DROP AND PICK UP, TURN RIGHT INTO SOMPANO STREET, PROCEED AND TURN LEFT INTO MOFOBE STREET, TURN LEFT INTO NXUMALO DRIVE, PROCEED AND TURN RIGHT INTO NZWANZWA DRIVE, TURN LEFT INTO NXUMALO DRIVE, PROCEED INTO KHUTSONG MAIN TAXI RANK ON NXUMALO STREET, DROP OFF AND LOAD,

RETURN THE SAME ROUTE

- 7.1.1.1 CARLETONVILLE MAIN TAXI RANK (Origin), Khutsong South Taxi Rank (Khutsong South) (Destination) -GPWRDMCUTA0303A(10000M10000800049949)FROM CARLTONVILLE MAIN TAXI RANK, LOAD, TURN RIGHT INTO ONYX DRIVE, TURN LEFT INTO ANNAN ROAD, PROCEED AND TURN LEFT INTO SOUTH STREET, TURN RIGHT INTO ADA STREET, PROCEED AND TURN RIGHT INTO OBERHOLZER MAIN TAXI RANK, LOAD AND PROCEED PASS TRAFFIC DEPARTMENT AND JOIN R500, TURN LEFT INTO WELVERDIEND ROAD AND PROCEED TO WATERSEDGE GARAGE, DROP OFF, PROCEED TO LIVING GOLD, DROP OFF AND LOAD, PROCEED AND TURN LEFT INTO KHUTSONG SOUTH MAIN TAXI RANK,DROP OFF AND LOAD ALTERNATE TO ROUTE GPWRDMCUTA0303
- 7.1.1.1 CARLETONVILLE MAIN TAXI RANK (Origin), MPONENG MINE TAXI RANK (Western Deep levels South) (Destination) -GPWRDMCUTA0324(10000M1001EZ00049950)FROM CARLTONVILLE MAIN TAXI RANK, TURN RIGHT INTO ONYX DRIVE, TURN RIGHT INTO ANNAN ROAD, PROCEED INTO R500, PROCEED TO WALMASERU SETTLEMENT, DROP OFF AND PICK UP, TURN RIGHT INTO PRIVATE ROAD AND PROCEED TO MPONENG MINE TAXI RANK AND

RETURN THE SAME ROUTE

- 7.1.1.1 CARLETONVILLE MAIN TAXI RANK (Origin), DEPAN FARMS AND BRANDVLEI FARMS (Destination) -GPWRDMCUTA0329(10000M1001F100049951)FROM CARLTONVILLE MAIN TAXI RANK, TURN RIGHT ONXY DRIVE, TURN RIGHT INTO ANNAN ROAD, PROCEED INTO STATION STREET, TURN LEFT INTO VAN ZYL STREET, LOAD, TURN LEFT INTO ADA ROAD, PROCEED INTO R500, PROCEED TO DEPAN FARMS, DROP OFF AND LOAD, PROCEED PASS FOURWAY STOP, TURN RIGHT INTO KRUGERSDORP ROAD, PROCEED TO BRANDTVLEI, DROP OFF AND PICK UP AT BRANDTVLEI GARAGE, MAKE A U-TURN AND RETURN BACK THE SAME ROUTE
- 7.1.1.1 CARLETONVILLE MAIN TAXI RANK (Origin), NEW INDUSTRIAL (HAWLAGE STREET TAXI RANK) (Destination) -GPWRDMCUTA0333(10000M1001EX00049952)FROM CARLTONVILLE MAIN TAXI RANK, TURN RIGHT INTO ONYX DRIVE, PROCEED INTO ARGATE STREET, TURN RIGHT INTO AGNEW ROAD, PROCEED ACROSS RAILWAY LINE, TURN LEFT INTO HAWLAGE STREET, PROCEED AND ENTER INTO INDUSTRIA AREA HAWLAGE STREET TAXI RANK,

RETURN THE SAME ROUTE

7.1.1.1 KHUTSONG EXTENSION 3 MAIN TAXI RANK (NXUMALO STREET) (Origin), WELVERDIEND MAIN TAXI RANK (on 10th Avenue) (Destination) - GPWRDMCUTA0336(10000E10000100049953)FROM KHUTSONG MAIN TAXI RANK ON NXUMALO STREET, TURN LEFT INTO NZWANZWA DRIVE, PROCEED AND TURN RIGHT INTO SOMPANE DRIVE, PROCEED AND TURN RIGHT INTO WEVERDIEND ROAD, DROP OFF AND LOAD, PROCEED AND TURN LEFT INTO SEVENTEETH AVENUE, TURN RIGHT INTO TENTH AVENUE, PROCEED AND ENTER THE WELVERDIEND MAIN TAXI RANK ON 10TH AVENUE,

RETURN BACK THE SAME ROUTE

7.1.1.1 KHUTSONG EXTENSION 3 MAIN TAXI RANK (NXUMALO STREET) (Origin), Carletonville Taxi Rank (EXT 7& 9) (Destination) - GPWRDMCUTA0334(10000E1001EW00049954)FROM KHUTSONG MAIN TAXI RANK ON NXUMALO STREET, TURN LEFT INTO NZWANZWA DRIVE, PROCEED AND TURN RIGHT INTO SOMPANE DRIVE, TURN LEFT INTO WELVERDIEND ROAD, PROCEED AND TURN RIGHT INTO R500, PROCEED AND TURN LEFT AFTER THE BRIDGE INTO STATION STREET, PROCEED AND TURN LEFT INTO PAUL KRUGER STREET, TURN RIGHT INTO ONYX DRIVE, TURN RIGHT INTO CORRONATION STREET, TURN LEFT INTO BLOUBERG STREET, DROP OFF AND PICK UP ALL THE WAY

AND RETURN ALONG THE SAME ROUTE

7.1.1.1 KHUTSONG EXTENSION 3 MAIN TAXI RANK (NXUMALO STREET) (Origin), Carletonville Taxi Rank (EXT 7& 9) (Destination) - GPWRDMCUTA0335(10000E1001EW00049955)FROM KHUTSONG MAIN TAXI RANK ON NXUMALO STREET, TURN LEFT INTO NZWANZWA DRIVE, PROCEED AND TURN RIGHT INTO SOMPANE DRIVE, TURN LEFT INTO WELVERDIEND ROAD, PROCEED AND TURN RIGHT INTO R500, PROCEED AND TURN LEFT AFTER THE BRIDGE INTO STATION STREET, PROCEED AND TURN LEFT INTO PAUL KRUGER STREET, TURN RIGHT INTO ONYX DRIVE, TURN RIGHT INTO CORRONATION STREET, TURN LEFT INTO BLOUBERG STREET, DROP OFF, PICK UP ALL THE WAY

ON RETURN DROP OFF AND PICK UP AT CHECKER'S STORE

AND RETURN ALONG THE SAME ROUTE

7.1.1.2 CARLETONVILLE MAIN TAXI RANK (Origin), HARMONY GOLD MINE TAXI RANK (Destination) -GPWRDMCUTA0337(10000M1001EY00049956)FROM THE CARLETONVILLE MAIN TAXI RANK, TURN LEFT INTO ONYX DRIVE. PROCEED TO CHECKERS, DROP OFF AND LOAD, PROCEED AND TURN RIGHT INTO N12 / R29, PROCEED AND TURN LEFT INTO HARMONEY DRIVE, PROCEED INTO HARMONY MINE NO.1 TAXI RANK, DROP OFF AND PICK UP, RETURN TO HARMONY DRIVE AND PROCEED TO HARMONY MINE NO. 3 TAXI RANK DROP AND PICK UP,

RETURN THE SAME ROUTE

7.1.1.2 CARLETONVILLE MAIN TAXI RANK (Origin), JOHANNESBURG PARK CITY MAIN TAXI RANK (Destination) -GPWRDM(CUTA)0313(10000M1001S010119737)FROM CARLETONVILLE MAIN TAXI RANK)TURN RIGHT INTO ONYX DRIVE, PROCEED INTO AGATE STR, TURN RIGHT INTO AGNEW ROAD, TURN LEFT INTO N12 TO JOHANNESBURG, TURN RIGHT INTO R558, TURN LEFT AND PROCEED ACROSS RAILWAY LINE INTO LENASIA DRIVE, ENTER LENASIA MAIN TAXI RANK DROP OFF AND PROCEED INTO NERVANE DRIVE, TURN RIGHT INTO N12, TURN LEFT INTO SOUTH GATE SHOPPING MALL MAIN TAXI RANK, DROP OFF ONLY, RETURN TO N12, PROCEED AND TURN LEFT INTO RISSIK STREET, PROCEED AND TURN RIGHT INTO DE VILLIERS STR.. PROCEED AND TURN LEFT INTO WANDERES STREET, PROCEED AND TURN LEFT INTO PARK CITY MAIN TAXI RANK DROP OFF LOAD

AND BACK SAME ROUTE.

- 1) AOGPGP0110131 2) RJ MATSOSO 6805085554083
- 3) 1131 KHUTSONG SOUTH, KHUTSONG, CARLETONVILLE, 2499 CARLETONVILLE UNITED TAXI ASSOCIATION
 5) 1 x 14 (Seating)

Gazette Number: WR30 (18 Apr 2012)

- 4) not available New OL
- 6)
- 7.1.) Proposed List of Routes
- 7.1.1.) Minibus taxi-type service
- 7.1.1.1. CARLETONVILLE MAIN TAXI RANK (Origin), KHUTSONG EXTENSION 3 MAIN TAXI RANK (NXUMALO STREET) (Destination) - GPWRDMCUTA0303(10000M10000E00049932)FROM CARLETONVILLE MAIN TAXI RANK)TURN RIGHT INTO ONYX DRIVE, PROCEED INTO AGATE STR, TURN RIGHT INTO AGNEW ROAD, TURN LEFT INTO N12 TO JOHANNESBURG, TURN RIGHT INTO R558, TURN LEFT AND PROCEED ACROSS RAILWAY LINE INTO LENASIA DRIVE, ENTER LENASIA MAIN TAXI RANK DROP OFF AND PROCEED INTO NERVANE DRIVE, TURN RIGHT INTO N12, TURN LEFT INTO SOUTH GATE SHOPPING MALL MAIN TAXI RANK, DROP OFF ONLY, RETURN TO N12, PROCEED AND TURN LEFT INTO RISSIK STREET, PROCEED AND TURN RIGHT INTO DE VILLIERS STR... PROCEED AND TURN LEFT INTO WANDERES STREET, PROCEED AND TURN LEFT INTO PARK CITY MAIN TAXI RANK DROP OFF LOAD

AND BACK SAME ROUTE.

7.1.1.2. CARLETONVILLE MAIN TAXI RANK (Origin), HARMONY GOLD MINE TAXI RANK (Destination) -GPWRDMCUTA0337(10000M1001EY00049956)FROM THE CARLETONVILLE MAIN TAXI RANK, TURN LEFT INTO ONYX DRIVE. PROCEED TO CHECKERS, DROP OFF AND LOAD, PROCEED AND TURN RIGHT INTO N12 / R29, PROCEED AND TURN LEFT INTO HARMONEY DRIVE, PROCEED INTO HARMONY MINE NO.1 TAXI RANK, DROP OFF AND PICK UP, RETURN TO HARMONY DRIVE AND PROCEED TO HARMONY MINE NO. 3 TAXI RANK DROP AND PICK UP,

RETURN THE SAME ROUTE

7.1.1.3. CARLETONVILLE MAIN TAXI RANK (Origin), JOHANNESBURG PARK CITY MAIN TAXI RANK (Destination) -GPWRDM(CUTA)0313(10000M1001S010119737)FROM CARLETONVILLE MAIN TAXI RANK)TURN RIGHT INTO ONYX DRIVE, PROCEED INTO AGATE STR, TURN RIGHT INTO AGNEW ROAD, TURN LEFT INTO N12 TO JOHANNESBURG, TURN RIGHT INTO R558, TURN LEFT AND PROCEED ACROSS RAILWAY LINE INTO LENASIA DRIVE, ENTER LENASIA MAIN TAXI RANK DROP OFF AND PROCEED INTO NERVANE DRIVE, TURN RIGHT INTO N12, TURN LEFT INTO SOUTH GATE SHOPPING MALL MAIN TAXI RANK, DROP OFF ONLY, RETURN TO N12, PROCEED AND TURN LEFT INTO RISSIK STREET, PROCEED AND TURN RIGHT INTO DE VILLIERS STR.. PROCEED AND TURN LEFT INTO WANDERES STREET, PROCEED AND TURN LEFT INTO PARK CITY MAIN TAXI RANK DROP OFF LOAD

AND BACK SAME ROUTE.

7.1.1.4. KHUTSONG EXTENSION 3 MAIN TAXI RANK (NXUMALO STREET) (Origin), Carletonville Taxi Rank (EXT 7& 9) (Destination) - GPWRDMCUTA0334(10000E1001EW00049954)FROM KHUTSONG MAIN TAXI RANK ON NXUMALO STREET, TURN LEFT INTO NZWANZWA DRIVE, PROCEED AND TURN RIGHT INTO SOMPANE DRIVE, TURN LEFT INTO WELVERDIEND ROAD, PROCEED AND TURN RIGHT INTO R500, PROCEED AND TURN LEFT AFTER THE BRIDGE INTO STATION STREET, PROCEED AND TURN LEFT INTO PAUL KRUGER STREET, TURN RIGHT INTO ONYX DRIVE, TURN RIGHT INTO CORRONATION STREET, TURN LEFT INTO BLOUBERG STREET, DROP OFF AND PICK UP ALL THE WAY

AND RETURN ALONG THE SAME ROUTE

7.1.1.5. KHUTSONG EXTENSION 3 MAIN TAXI RANK (NXUMALO STREET) (Origin), Carletonville Taxi Rank (EXT 7& 9) (Destination) - GPWRDMCUTA0335(10000E1001EW00049955)FROM KHUTSONG MAIN TAXI RANK ON NXUMALO STREET, TURN LEFT INTO NZWANZWA DRIVE, PROCEED AND TURN RIGHT INTO SOMPANE DRIVE, TURN LEFT INTO WELVERDIEND ROAD, PROCEED AND TURN RIGHT INTO R500, PROCEED AND TURN LEFT AFTER THE BRIDGE INTO STATION STREET, PROCEED AND TURN LEFT INTO PAUL KRUGER STREET, TURN RIGHT INTO ONYX DRIVE, TURN RIGHT INTO CORRONATION STREET, TURN LEFT INTO BLOUBERG STREET, DROP OFF, PICK UP ALL THE WAY

ON RETURN DROP OFF AND PICK UP AT CHECKER'S STORE

AND RETURN ALONG THE SAME ROUTE

7.1.1.6. CARLETONVILLE MAIN TAXI RANK (Origin), NEW INDUSTRIAL (HAWLAGE STREET TAXI RANK) (Destination) -GPWRDMCUTA0333(10000M1001EX00049952)FROM CARLTONVILLE MAIN TAXI RANK,TURN RIGHT INTO ONYX DRIVE, PROCEED INTO ARGATE STREET, TURN RIGHT INTO AGNEW ROAD, PROCEED ACROSS RAILWAY LINE, TURN LEFT INTO HAWLAGE STREET, PROCEED AND ENTER INTO INDUSTRIA AREA HAWLAGE STREET TAXI RANK,

RETURN THE SAME ROUTE

7.1.1.7. KHUTSONG EXTENSION 3 MAIN TAXI RANK (NXUMALO STREET) (Origin), WELVERDIEND MAIN TAXI RANK (on 10th Avenue) (Destination) - GPWRDMCUTA0336(10000E10000100049953)FROM KHUTSONG MAIN TAXI RANK ON NXUMALO STREET, TURN LEFT INTO NZWANZWA DRIVE, PROCEED AND TURN RIGHT INTO SOMPANE DRIVE, PROCEED AND TURN RIGHT INTO WEVERDIEND ROAD, DROP OFF AND LOAD, PROCEED AND TURN LEFT INTO SEVENTEETH AVENUE, TURN RIGHT INTO TENTH AVENUE, PROCEED AND ENTER THE WELVERDIEND MAIN TAXI RANK ON 10TH AVENUE,

RETURN BACK THE SAME ROUTE

7.1.1.8. CARLETONVILLE MAIN TAXI RANK (Origin), MPONENG MINE TAXI RANK (Western Deep levels South) (Destination) -GPWRDMCUTA0324(10000M1001EZ00049950)FROM CARLTONVILLE MAIN TAXI RANK, TURN RIGHT INTO ONYX DRIVE, TURN RIGHT INTO ANNAN ROAD, PROCEED INTO R500, PROCEED TO WALMASERU SETTLEMENT, DROP OFF AND PICK UP, TURN RIGHT INTO PRIVATE ROAD AND PROCEED TO MPONENG MINE TAXI RANK AND

RETURN THE SAME ROUTE

- 7.1.1.9. CARLETONVILLE MAIN TAXI RANK (Origin), DEPAN FARMS AND BRANDVLEI FARMS (Destination) -GPWRDMCUTA0329(10000M1001F100049951)FROM CARLTONVILLE MAIN TAXI RANK, TURN RIGHT ONXY DRIVE, TURN RIGHT INTO ANNAN ROAD, PROCEED INTO STATION STREET, TURN LEFT INTO VAN ZYL STREET, LOAD, TURN LEFT INTO ADA ROAD, PROCEED INTO R500, PROCEED TO DEPAN FARMS, DROP OFF AND LOAD, PROCEED PASS FOURWAY STOP, TURN RIGHT INTO KRUGERSDORP ROAD, PROCEED TO BRANDTVLEI, DROP OFF AND PICK UP AT BRANDTVLEI GARAGE, MAKE A U-TURN AND RETURN BACK THE SAME ROUTE
- 7.1.1.1 CARLETONVILLE MAIN TAXI RANK (Origin), KHUTSONG EXTENSION 3 MAIN TAXI RANK (NXUMALO STREET) (Destination) - GPWRDMCUTA0331(10000M10000E00049948)FROM CARLTONVILLE MAIN TAXI RANK, LOAD, TURN RIGHT INTO ONYX DRIVE, TURN LEFT ANNAN ROAD,TURN LEFT INTO SOUTH STREET, TURN RIGHT INTO ADA STREET, PROCEED AND TURN LEFT INTO WELVERDIEND ROAD, TURN LEFT INTO KHUTSONG SOUTH MAIN TAXI RANK. DROP AND PICK UP, TURN RIGHT INTO SOMPANO STREET, PROCEED AND TURN LEFT INTO MOFOBE STREET, TURN LEFT INTO NXUMALO DRIVE, PROCEED AND TURN RIGHT INTO NZWANZWA DRIVE, TURN LEFT INTO NXUMALO DRIVE, PROCEED INTO KHUTSONG MAIN TAXI RANK ON NXUMALO STREET, DROP OFF AND LOAD,

RETURN THE SAME ROUTE

- 7.1.1.1 CARLETONVILLE MAIN TAXI RANK (Origin), Khutsong South Taxi Rank (Khutsong South) (Destination) -GPWRDMCUTA0303A(10000M1000080049949)FROM CARLTONVILLE MAIN TAXI RANK, LOAD, TURN RIGHT INTO ONYX DRIVE, TURN LEFT INTO ANNAN ROAD, PROCEED AND TURN LEFT INTO SOUTH STREET, TURN RIGHT INTO ADA STREET, PROCEED AND TURN RIGHT INTO OBERHOLZER MAIN TAXI RANK, LOAD AND PROCEED PASS TRAFFIC DEPARTMENT AND JOIN R500, TURN LEFT INTO WELVERDIEND ROAD AND PROCEED TO WATERSEDGE GARAGE, DROP OFF, PROCEED TO LIVING GOLD, DROP OFF AND LOAD, PROCEED AND TURN LEFT INTO KHUTSONG SOUTH MAIN TAXI RANK,DROP OFF AND LOAD ALTERNATE TO ROUTE GPWRDMCUTA0303
- 7.1.1.1 CARLETONVILLE MAIN TAXI RANK (Origin), EAST DRIEFONTEIN MINE TAXI RANK (Driefontein) (Destination) -GPWRDMCUTA0321(10000M10000P00049946)FROM CARLETONVILLE MAIN TAXI RANK,TURN RIGHT INTO ONYX DRIVE, PROCEED INTO AGATE STREET, TURN RIGHT INTO AGNEW ROAD, TURN LEFT INTO N12, PROCEED TO CEMENTATION, DROP OFF, PROCEED AND TURN RIGHT INTO LEEUWPOORT DRIVE, TURN RIGHT INTO EAST DRIEFONTEIN MINE TAXI RANK AND

BACK THE SAME ROUTE.

7.1.1.1 CARLETONVILLE MAIN TAXI RANK (Origin), WESTDRIEFONTEIN MINE TAXI RANK (Westdriefontein) (Destination) -GPWRDMCUTA0322(10000M10000Q00049947)FROM CARLETONVILLE MAIN TAXI RANK, TURN RIGHT INTO ONYX DRIVE, PROCEED INTO AGATE STREET, TURN RIGHT INTO AGNEW ROAD, TURN LEFT INTO N12, TURN RIGHT INTO PRIVATE ROAD, DROP OFF AT MARRIED COUTERS, PROCEED TO NO. 4 MINE TAXI RANK, DROP OFF AND PICK UP, RETURN THE SAME ROUTE 7.1.1.1 CARLETONVILLE MAIN TAXI RANK (Origin), COROBRICKOR MAIN TAXI RANK (Destination) -GPWRDMCUTA0328(10000M1001F000049944)FROM CARLETONVILLE MAIN TAXI RANK, TURN RIGHT INTO ONYX DRIVE, PROCEED INTO AGATE STREET. TURN RIGHT INTO AGNEW ROAD, TURN LEFT INTO N12, PROCEED TO CEMENTATION, DROP OFF ONLY, PROCEED AND TURN RIGHT INTO LEEUWPOORT DRIVE, PROCEED TO LEEUWPOORT SQUATERS CAMP, PROCEED TO LEEUWPOORT MAIN TAXI RANK, DROP-PICKUP, AND REJOIN LEEUWPOORT DR. TURN RIGHT INTO N12, TURN LEFT INTO COROBRICKOR MAIN TAXI RANK

AND BACK THE SAME ROUTE

7.1.1.1 CARLETONVILLE MAIN TAXI RANK (Origin), WELVERDIEND MAIN TAXI RANK (on 10th Avenue) (Destination) -GPWRDMCUTA0304(10000M10000100049945)FROM CARLETONVILLE MAIN TAXI RANK, TURN RIGHT INTO ONYX DRIVE, TURN LEFT INTO ANNAN ROAD, AND TURN LEFT INTO STATION STREET. PROCEED INTO OBERHOLZER MAIN TAXI RANK PICKUP ONLY, AND PROCEED PASS FRIENDLY SUPERMARKET, PROCEED INTO R501, PROCEED PASS WELVERDIEND POLICE STATION, OFFLOAD AND PICK UP, MAKE A U-TURN AT POLICE STATION AND REJOIN R501, TURN LEFT AND CROSS RAIL-LINE INTO 17TH AVENUE, TURN LEFT INTO 10TH AVENUE, TURN RIGHT INTO WELVERDIEND MAIN TAXI RANK AND

RETURN USING SAME ROUTE

7.1.1.1 CARLETONVILLE MAIN TAXI RANK (Origin), Leratong Hospital Main Taxi Rank (Destination) -GPWRDMCUTA0315(10000M1000CO10049941)FROM CARLETONVILLE MAIN TAXI RANK, TURN RIGHT INTO ONYX DRIVE. PROCEED INTO AGATE STREET. TURN RIGHT INTO AGNEW ROAD, TURN LEFT INTO N12 TO JOHANNESBURG, TURN LEFT INTO R28, PROCEED PASS RANDFONTEIN INTO MAIN REEF ROAD TO KRUGERSDORP, TURN LEFT INTO MONUMENT ROAD, PROCEED INTO KRUGER STREET, TURN LEFT INTO LUIPAARD MAIN TAXI RANK DROP OFF ONLY AND PROCEED LEFT INTO PRETORIA STREET, PROCEED INTO KRUGERSDORP MAIN TAXI RANK, DROP OFF ONLY, PROCEED AND TURN RIGHT INTO R558, PROCEED INTO ADCOCK ROAD, PROCEED INTO LERATONG HOSPITAL MAIN TAXI RANK DROP AND LOAD,

BACK THE SAME ROUTE

7.1.1.1 CARLETONVILLE MAIN TAXI RANK (Origin), WESTONARIA MAIN TAXI RANK (DAVIES STREET) (Destination) -GPWRDMCUTA0338(10000M1000VO10049942)FROM CARLETONVILLE MAIN TAXI RANK, TURN RIGHT INTO ONYX DRIVE, PROCEED INTO AGATE STREET. TURN RIGHT INTO AGNEW ROAD, TURN LEFT INTO N12, PROCEED AND TURN RIGHT INTO BLIGNAUT LAAN, PROCEED INTO VAN REEBECK STREET, TURN LEFT INTO DAVIE STREET, PROCEED AND ENTER THE WESTONARIA MAIN TAXI RANK,

RETURN THE SAME ROUTE

7.1.1.1 CARLETONVILLE MAIN TAXI RANK (Origin), Tshwane Main Taxi Rank (Bloed Street) (Destination) -GPWRDMCUTA0345(10000M1001EV10049938)FROM CARLETONVILLE MAIN TAXI RANK, TURN RIGHT INTO ONYX DRIVE, TURN LEFT INTO ANNAN ROAD, TURN LEFT INTO STATION STREET, TURN LEFT INTO TARLTON, PROCEED INTO R500 PASS TRAFFIC DEPARTMENT, PASS DE PAN SETTLEMENT, TURN RIGHT INTO N14, TURN RIGHT AT THE T-JUNCTION INTO HEKPOORT/KRUGERSDORP ROAD, TURN LEFT TO REJOIN N14, TURN LEFT AT 4 WAY- STOP AT MULDERSDRIFT GARAGE, DROP OFF ONLY PROCEED AND TURN LEFT INTO CENTURION MAIN TAXI RANK, DROP OFF ONLY, PROCEED INTO R28 AND ENTER BOSMAN STREET TURN RIGHT INTO SOUTHPANSBERG STREET AND ENTER BLOED STREET MAIN TAXI RANK DROP OFF,

RETURN: TURN LEFT INTO SCHUBBAT STREET, PROCEED TO R28, PROCEED AND RETURN BACK THE SAME ROUTE

7.1.1.1 CARLETONVILLE MAIN TAXI RANK (Origin), Baragwanath Hospital Main Taxi Rank (old Potchefstroom Road) (Destination) - GPWRDMCUTA0312(10000M10008210049939)FROM CARLETONVILLE MAIN TAXI RANK, TURN RIGHT INTO ONYX DRIVE, PROCEED INTO AGATE STREET, TURN RIGHT INTO AGNEW ROAD, TURN LEFT INTO N12 TO JOHANNESBURG, TURN LEFT INTO R68, TURN RIGHT INTO OLD POTCH RD (SOWETO), PROCEED PASS MOROKA POLICE STATION INTO BARAGWANATH HOSPITAL MAIN TAXI RANK, DROP OFF AND LOAD

AND BACK SAME ROUTE.

7.1.1.2 CARLETONVILLE MAIN TAXI RANK (Origin), Deelkraal Mine Taxi Rank (Deelkraal) (Destination) -GPWRDMCUTA0319(10000M10000700049935)FROM CARLETONVILLE MAIN TAXI RANK, TURN LEFT INTO ONYX DRIVE. PROCEED AND TURN RIGHT INTO N12/ R29, TURN LEFT INTO WELVERDIEND / EANDSRAND DRIVE, PROCEED AND TURN RIGHT INTO DEELKRAAL DRIVE, PROCEED AND TURN LEFT INTO DEELKRAAL VILLAGE, DROP OFF AND PICK UP AND PROCEED INTO DEELKRAAL MINE MAIN TAXI RANK DROP PICKUP

AND BACK SAME ROUTE.

7.1.1.2 CARLETONVILLE MAIN TAXI RANK (Origin), Blyvoor Mine Taxi Rank (Blyvoor Rank) (Destination) -GPWRDMCUTA0305(10000M10000C00049937)FROM CARLETONVILLE MAIN TAXI RANK, TURN LEFT, INTO ONYX DRIVE, PROCEED, TURN LEFT INTO DOLOMITE DRIVE, PROCEED AND TURN RIGHT INTO N12 / R 29, TURN LEFT INTO BLYVOOR DRIVE, TURN LEFT INTO BLYVOOR VILLAGE MAIN TAXI RANK, DROP OFF AND PICKUP, PROCEED TO NEW VILLAGE SETTLEMENT, TURN RIGHT INTO VALHALLA STREET DROP OFF AND PICK UP, PROCEED INTO 40TH AVE, PROCEED AND CURVE INTO 35TH AVENUE, PROCEED INTO NO. 2 AND NO. 3 MINE TAXI RANK DROP OFF PICKUP

AND BACK SAME ROUTE.

GOODWOOD

Address to which representations must be submitted: The Secretary, Local Road Transportation Board, Private Bag X8, Goodwood, 7460, and the respective applicant.

Adres waarheen vertoë gerig moet word: Die Sekretaris, Plaaslike Padvervoerraad, Privaat Sak X8, Goodwood, 7460, en die betrokke applikant.

Full particulars in respect of each application are open to inspection at the Local Road Transportation Board's Office, 5 Magnolia, Valencia Park, 1201.

Volle besonderhede ten opsigte van elke aansoek lê ter insae by die Plaaslike Padvervoerraad se Kantoor, Magnolia 5, Valencia Park, 1201.

FROM/VAN: 2012/07/06 FROM/VAN: N555 TO/TOT: 2012/07/06 TO/TOT: N555

OP.8227872. (2) PHUMELO S S ID NO 8804115733088. (3) DISTRICT: WYNBERG. POSTAL ADDRESS: BOX 33052, NYANGA, PHILLIPI, 7785 C/O CATA WYNBERG/CLAREMONT BRANCH NYANGA TERMINUS, 06 SITHANDATHU AVENUE, NYANGA EAST, 7755. (4) ADDITIONAL AUTHORITY, PERMIT NO. 1790159/2 FROM PHUMELO S S (15 X PASSENGERS, DISTRICT: WYNBERG). (5) 1 X 15 PASSENGERS. (6) THE CONVEYANCE OF TAXI PASSENGERS. (7) AUTHORITY: Permit No. 1790159/2 J15 SAMORA MACHEL - CLAREMONT FROM SAMORA MACHEL INTO OLIVER TAMBO DRIVE, RIGHT INTO VANGUARD DRIVE, LEFT INTO LANSDOWNE ROAD, RIGHT INTO JAN SMUTS DRIVE, LEFT INTO TURFHALL ROAD, RIGHT INTO PRINCE ARTHUR ROAD, LEFT INTO LANSDOWNE ROAD, RIGHT INTO FIR STREET TO TAXI RANK IN CLAREMONT AND RETURN. L41 SAMORA - WYBERG _____ FROM SAMORA MACHEL INFORMAL TAXI RANK INTO OLIVER TAMBO DRIVE RIGHT INTO VANGUARD DRIVE LEFT INTO LANSDOWNE RD AROUND THE CIRCLE INTO WETTON LEFT INTO MAROM RD LEFT INTO THOMAS ROAD TO THE WYNBERG TAXI RANK AND RETURN. A56 NYANGA-EAST LONDON _____. FROM THE TAXI RANK IN NYANGA, INTO SITHANDDATU DRIVE, LEFT INTO ZWELITSHA DRIVE, LEFT INTO MILLER ROAD, RIGHT INTO OWEN ROAD, RIGHT INTO KLIPFONTEIN ROAD, LEFT INTO OUARRY ROAD, RIGHT INTO SETTLERS WAY (N2), ALONG N2 TO EAST LONDON AND RETURN ALONG THE SAME ROUTE. 5 GUGULETU-CLAREMONT _____ FROM TAXI RANK AT NY 1 AND KLIPFONTEIN ROAD GUGULETU, RIGHT INTO NY 1, LEFT INTO NY 75, RIGHT INTO NY 72, RIGHT INTO LANSDOWNE ROAD, RIGHT INTO JAN SMUTS DRIVE, LEFT INTO TURFHALL ROAD, RIGHT INTO PRINCE ARTHUR ROAD, LEFT INTO LANSDOWNE ROAD, ALONG LANSDOWNE ROAD WHICH BECOMES STANHOPE ROAD, RIGHT INTO STATION ROAD TO TAXI RANK AT RAILWAY STATION CLAREMONT AND RETURN ALONG THE SAME ROUTE. 429 CROSS ROADS-CLAREMONT _____ FROM TAXI RANK IN CROSS ROADS, INTO LANSDOWNE ROAD, RIGHT INTO JAN SMUTS DRIVE, LEFT INTO TURFHALL ROAD, RIGHT INTO PRINCE ARTHUR STREET, LEFT TNTO LANSDOWNE ROAD, ALONG LANSDOWNE ROAD, LEFT INTO STANHOPE ROAD, RIGHT INTO STATION ROAD TO TAXI RANK IN STATION ROAD CLAREMONT AND RETURN ALONG THE SAME ROUTE. L35 LOWER CROSSROADS-WYNBERG ------FROM THE TAXI RANK IN QWANGI STREET, TURN RIGHT INTO STOCK ROAD, TURN LEFT INTO LANSDOWNE ROAD TO WETTON CIRCLE ALONG WETTON ROAD, TURN LEFT INTO MORON ROAD TO TAXI RANK AT WYNBERG AND RETURN AS FOLLOWS: RIGHT INTO CHURCH STREET INTO EGHAM STREET, INTO WETTON ROAD ALONG WETTON ROAD TO WETTON CIRCLE INTO LANSDOWNE ROAD, TURN RIGHT INTO EISLEBEN ROAD, TURN LEFT INTO SYMPHONY WAY, TURN RIGHT INTO SPORT ROAD, TURN LEFT INTO NONDLWANA ROAD, TURN RIGHT INTO THEKWANE ROAD, TURN LEFT INTO LANSDOWNE ROAD LEFT TO INDWE STREET, TURN LEFT INTO MYEZO DRIVE, TURN RIGHT INTO LUZUKO DRIVE, INTO NGQWANGI ROAD TO LOWER CROSS ROADS TAXI RANK.

H10 NYANGA-LADY FRERE

FROM TAXI RANK AT NYANGA, RIGHT INTO EMMS DRIVE, RIGHT INTO SITHANDATHU STREET, LEFT INTO NTLANGANO STREET, INTO BORCHARDS QUARRY ROAD, LEFT ONTO N2 ONTO R300 ONTO N1, ALONG N1 TO BEAUFORT WEST, IN DONKIN STREET, RIGHT INTO VOORTREKKER STREET, INTO R61, ALONG R61 TO ABERDEEN, LEFT ONTO R57 ΤO GRAAFF REINET, INTO KOLLEGE STREET TO CHURCH STREET GRAAFF REINET, RIGHT ΤO CALEDON STREET, ALONG R57 THEN ALONG THE R61 TO CRADOCK, INTO MORTIMER STREET, CRADOCK, ALONG R32 TO COOKHOUSE BACK ALONG R32 TO CRADOCK, THEN ALONG R61 TO QUEENSTOWN, RIGHT INTO ROBERTSON ROAD, RIGHT INTO CALDERWOOD STREET TO TAXI RANK IN CALDERWOOD STREET, QUEENSTOWN RIGHT INTO CATHCART ROAD, ALONG R61 TO TAXI RANK IN LADY FRERE AND RETURN ALONG THE SAME ROUTE. A53 NYANGA-UMTATA _____ FROM THE TAXI RANK IN NYANGA, INTO SITHANDDATU DRIVE, LEFT INTO ZWELITSHA DRIVE, LEFT INTO MILLER ROAD, RIGHT INTO OWEN ROAD, RIGHT INTO KLIPFONTEIN ROAD, LEFT INTO QUARRY ROAD, RIGHT INTO SETTLERS WAY (N2), LEFT ONTO R300, RIGHT ONTO N1, ALONG N1 TO BEAUFORT WEST, RIGHT ONTO R61, ALONG R61 TO ABERDEEN, LEFT ONTO R57 TO GRAAF-REINET, RIGHT ONTO R61 TO TAXI RANK IN UMTATA AND RETURN ALONG THE SAME ROUTE. A54 NYANGA-TELLE BRIDGE _____ FROM THE TAXI RANK IN NYANGA, INTO SITHANDDATU DRIVE, LEFT INTO ZWELITSHA DRIVE, LEFT INTO MILLER ROAD, RIGHT INTO OWEN ROAD, RIGHT INTO KLIPFONTEIN ROAD, LEFT INTO QUARRY ROAD, RIGHT INTO SETTLERS WAY (N2), LEFT ONTO R300, RIGHT ONTO N1, ALONG N1 TO COLESBERG, RIGHT ONTO R58 TO LADY GREY, RIGHT ONTO R393 TO STERKSPRUIT ONTO PALMIET AT TELLE BRIDGE AND RETURN ALONG THESAME ROUTE. A55 NYANGA-KING WILLIAMSTOWN _____ FROM THE TAXI RANK IN NYANGA, INTO SITHANDDATU DRIVE, LEFT INTO ZWELITSHA DRIVE, LEFT INTO MILLER ROAD, RIGHT INTO OWEN ROAD, RIGHT INTO KLIPFONTEIN ROAD, LEFT INTO QUARRY ROAD, RIGHT INTO SETTLERS WAY (N2), LEFT ONTO R300, RIGHT ONTO N1, ALONG N1 TO BEAUFORT WEST, RIGHT ONTO R61, ALONG R61 TO ABERDEEN, LEFT ONTO R57 TO GRAAF-REINET, RIGHT ONTO R63 TO KEISKAMMAHOEK, PROCEED ALONG R352 TO TANDALA, LEFT ONTO N2 TO KING WILLIAMSTOWN, RIGHT INTO WELLINGTON STREET TO TAXI RANK IN KING WILLIAMSTOWN AND RETURN ALONG THE SAME ROUTE. M27 SAMORA MACHEL-CLAREMONT ------FROM SAMORA MACHEL INTO OLIVER TAMBO DRIVE RIGHT INTO VANGUARD DRIVE RIGHT INTO LANSDOWNE ROAD LEFT INTO NY 1 LEFT INTO KLIPFONTEIN ROAD LEFT INTO SILVERSTREAM ROAD RIGHT INTO DOROTHY MAHLANGU STREET LEFT INTO DUINEFONTEIN ROAD RIGHT TURFHALL ROAD RIGHT INTO PRINCE ARTHUR ROAD LEFT INTO LANSDOWNE ROAD WHICH BECOMES STANHOPE ROAD RIGHT INTO FIR STREET TO CLAREMONT TAXI

RANK AND RETURN. 12 NYANGA-WYNBERG _____ FROM TAXI RANK AT NYANGA, ALONG EMMS DRIVE, RIGHT INTO LANSDOWNE ROAD TO WETTON CIRCLE, ALONG WETTON ROAD, LEFT INTO MORON ROAD TO TAXI RANK AT WYNBERG AND RETURN AS FOLLOWS: RIGHT INTO CHURCH STREET, RIGHT INTO EGHAM STREET, RIGHT INTO WETTON ROAD, ALONG WETTON ROAD TO WETTON CIRCLE, INTO LANSDOWNE ROAD, INTO EMMS DRIVE TO NYANGA TAXI RANK NYANGA. 13 NYANGA-CLAREMONT ------FROM TAXI RANK AT NYANGA, ALONG EMMS DRIVE, RIGHT INTO LANSDOWNE ROAD, RIGHT INTO JAN SMUTS DRIVE, LEFT INTO TURFHALL ROAD, RIGHT INTO PRINCE ARTHUR ROAD, LEFT INTO LANSDOWNE ROAD WHICH BECOMES STANHOPE ROAD, RIGHT INTO STATION ROAD TO TAXI RANK AT CLAREMONT RAILWAY STATION AND RETURN ALONG THE SAME ROUTE. 176 NYANGA-CLAREMONT VIA GUGULETU _____ FROM NYANGA TAXI RANK INTO EMMS DRIVE, LEFT INTO NY73, RIGHT INTO NY1, INTO EYONA TAXI RANK, INTO NY1, INTO KLIPFONTEIN ROAD IN GUGULETU, RIGHT INTO NY75, RIGHT INTO NY72, RIGHT INTO LANSDOWNE ROAD, RIGHT INTO JAN SMUTS DRIVE, LEFT INTO TURFHALL ROAD, RIGHT INTO PRINCE ARTHUR ROAD, LEFT INTO LANSDOWNE ROAD, ALONG LANSDOWNE ROAD WHICH BECOMES STANHOPE ROAD, RIGHT INTO STATION ROAD TO TAXI RANK AT RAILWAY STATION CLAREMONT AND RETURN ALONG THE SAME ROUTE. 177 NYANGA-CLAREMONT VIA GUGULETU -----FROM NYANGA TAXI RANK, RIGHT INTO EMMS DRIVE, LEFT INTO TERMINUS ROAD, RIGHT INTO NY78, LEFT INTO NY5, RIGHT INTO NY6, LEFT INTO NY108 BECOMES KLIPFONTEIN ROAD, INTO TAXI RANK INTO KLIPFONTEIN ROAD, LEFT INTO DUINEFONTEIN ROAD, RIGHT INTO TURFHALL ROAD, RIGHT INTO PRINCE ARTHUR ROAD, LEFT INTO LANSDOWNE ROAD, ALONG LANSDOWNE ROAD WHICH BECOMES STANHOPE STREET, RIGHT INTO STATION ROAD, CLAREMONT AT RAILWAY STATION, CLAREMONT AND RETURN ALONG SAME ROUTE. 178 NYANGA-CLAREMONT VIA PHILLIPI ------FROM TAXI RANK IN NYANGA, LEFT INTO EMMS DRIVE, WHICH BECOMES INGULUBE ROAD, INTO PHILLIPPI TAXI RANK INTO INGULUBE ROAD, LEFT INTO LANSDOWNE ROAD, RIGHT INTO JAN SMUTS DRIVE, LEFT INTO TURFHALL ROAD, RIGHT INTO PRINCE ARTHUR ROAD, LEFT INTO LANSDOWNE ROAD, INTO STANHOPE ROAD, RIGHT INTO STATION ROAD, TO TAXI RANK AT CLAREMONT RIALWAY STATION CLAREMONT AND RETURN ALONG THE SAME ROUTE. 179 NYANGA-CLAREMONT VIA CROSS ROAD _____ FROM NYANGA TAXI RANK, LEFT INTO EMMS DRIVE, RIGHT INTO SITHANDATHU ROAD, INTO CROSS ROADS INFORMAL TAXI RANK INTO STOCK ROAD, RIGHT INTO LANSDOWNE ROAD, RIGHT INTO JAN SMUTS DRIVE, LEFT INTO TURFHALL ROAD, RIGHT INTO PRINCE ARTHUR STREET, LEFT INTO LANSDOWNE ROAD, ALONG LANSDOWNE ROAD, LEFT INTO STANHOPE ROAD, RIGHT INTO STATION ROAD TO TAXI RANK IN STATION ROAD, CLAREMONT AND RETURN ALONG THE SAME ROUTE. 160 NYANGA-GUGULETU _____ FROM NYANGA INTO EMMS DRIVE, LEFT INTO TERMINUS ROAD, RIGHT INTO NY78, LEFT

INTO NY5, RIGHT INTO NY6, LEFT INTO NY108, LEFT INTO NY1, LEFT INTO NY3

WHICH BECOMES TERMINUS ROAD, RIGHT INTO TERMINUS ROAD TO NYANGA TAXI RANK. 160 CROSS ROADS - WYNBERG _____ FROM TAXI TERMINUS AT CROSS ROADS INTO STOCK ROAD, INTO LANSDOWNE ROAD TO WETTON CIRCLE, INTO WETTON ROAD, LEFT INTO MOROM ROAD TO TAXI FACILITY AT WYNBERG AND RETURN AS FOLLOWS: INTO CHURCH ROAD, INTO EGHAM ROAD, RIGHT INTO WETTON ROAD, REST OF ROUTE IS THEN THE SAME AS THE FORWARD JOURNEY. 175 NYANGA-WYNBERG VIA LOWER CROSS ROAD VIA PHILLIPI FROM NYANGA TAXI RANK, LEFT INTO EMMS DRIVE, LEFT INTO LANSDOWNE ROAD, RIGHT INTO STOCK ROAD, RIGHT INTO GUN FLOWER ROAD, LEFT INTO SHELVIT ROAD, LEFT INTO INGULUBE ROAD, RIGHT INTO NGWEBEBA ROAD, LEFT INTO RUTH FIRST, RIGHT INTO MOWOOD ROAD, LEFT INTO LANSDOWNE ROAD AROUND WETTON CIRCLE, INTO THOMAS ROAD TO THE WYNBERG TAXI RANK AND RETURN. 180 NYANGA-WYNBERG VIA GUGULETU _____ FROM NYANGA TAXI RANK RIGHT INTO EMMS DRIVE, LEFT INTO TERMINUS ROAD, TNTO NY3, RIGHT INTO NY1, RIGHT INTO EYONA RANK, LEFT INTO NY1, INTO LANSDOWNE ROAD, AROUND WETTON CIRCLE, ALONG WETTON ROAD, OVER ROSMEAD AVE, LEFT INTO MOROM ROAD TO TAXI RANK IN WYNBERG AND RETURN AS FOLLOWS: INTO CHURCH STREET, RIGHT INTO EGHAM STREET, RIGHT INTO WETTON ROAD, REST OF ROUTE IS THEN THE SAME AS THE FORWARD JOURNEY. 181 NYANGA-WYNBERG VIA PHILLIPI _____ FROM NYANGA TAXI RANK, LEFT INTO EMMS DRIVE WHICH BECOMES INGULUBE ROAD, INTO PHILLIPPI TAXI RANK INTO INGULUBE ROAD, LEFT INTO LANSDOWNE ROAD, AROUND WETTON CIRCLE INTO WETTON ROAD, ALONG WETTON ROAD OVER ROSMEAD AVENUE, LEFT INTO MOROM ROAD, INTO TAXI RANK IN WYNBERG AND RETURN AS FOLLOWS: INTO CHURCH STREET, INTO EGHAM STREET, RIGHT INTO WETTON ROAD, REST OF ROUTE IS THE SAME AS THE FORWARD JOURNEY. 182 NYANGA-WYNBERG VIA CROSS ROADS _____ FROM NYANGA TAXI RANK, LEFT INTO EMMS DRIVE, RIGHT INTO SITHANDATHU ROAD, LEFT INTO CROSS ROAD INFORMAL TAXI RANK, INTO STOCKS ROAD, RIGHT INTO LANSDOWNE ROAD, TO WETTON CIRCLE, INTO WETTON ROAD, LEFT INTO MOROM ROAD ΤO TAXI RANK AT WYNBERG AND RETURN AS FOLLOWS: INTO CHURCH STREET INTO EGHAM STREET, RIGHT INTO WETTON ROAD, REST OF ROUTE IS THEN THE SAME AS THE FORWARD JOURNEY. J7 JOE-BURG (CROSS ROAD)-CLAREMONT -----FROM JOE-BURG TAXI RANK LANSDOWNE ROAD, PROCEED DOWN LANSDOWNE ROAD, TURN RIGHT INTO JAN SMUTS DRIVE, THEN LEFT INTO TURFHALL ROAD, THEN RIGHT INTO PRINCE ARTHUR ROAD, THEN LEFT INTO LANSDOWNE ROAD, THEN RIGHT INTO FIR ROAD TO THE CLAREMONT TAXI RANK AND RETURN. K33 JOBURG (CROSS ROADS) - WYNBERG FROM JOBURG TAXI RANK INTO LANSDOWNE ROAD AROUND WETTON CIRCLE INTO WETTON ROAD, LEFT INTO MOROM ROAD, LEFT INTO THOMAS ROAD TO THE WYNBERG TAXI RANK AND RETURN.

FROM NYANGA RANK VIA PAARL, TOUWSRIVER, LAINGSBURG, BEAUFORT WEST,

M52 NYANGA - ST. MARKS

RANK

ABERDEEN, GRAAF REINETT, TARKASTAD, QUEENSTOWN TO ST. MARKS AND RETURN J25 NYANGA - MOUNT FLETCHER _____ FROM NYANGA RANK ONTO VANGUARD DRIVE ONTO N1, PAARL ROUTE VIA MBEKWENI PAARL VIA WORCESTER, LAINGSBURG, BEAUFORT WEST TO GRAAFF-REINET ONTO R61 ΤO CRADOCK, TARKASTAD, QUEENSTOWN, LADY FRERE ONTO R56 TO ELLIOT, MACLEAR TO MOUNT FLETCHER AND RETURN. L5 DELFT - WYNBERG VIA CLAREMONT _____ FROM THE TAXI RANK BETWEEN MANGO ROAD AND DELFT MAIN ROAD, LEFT INTO DELFT MAIN ROAD, TURN LEFT INTO SHEFFIELD ROAD, TURN RIGHT INTO LANSDOWNE ROAD, TURN RIGHT INTO JAN SMUTS DRIVE, LEFT INTO TURFHALL ROAD, RIGHT INTO PRINCE ARTHUR ROAD, RIGHT INTO LANSDOWNE ROAD WHICH BECOMES STANHOPE ROAD, RIGHT INTO STATION ROAD TO TAXI RANK AT CLAREMONT RAILWAY STATION. FROM TAXI

IN CLAREMONT INTO NEWRY ROAD, LEFT INTO MAIN ROAD, ALONG THE MAIN ROAD, LEFT INTO WETTON ROAD, WYNBERG ALONG WETTON ROAD, INTO OLD WETTON ROAD, RIGHT INTO THOMAS ROAD TO TAXI RANK IN MORON ROAD WYNBERG. L37 DELFT - WYNBERG AND RETURN

FROM THE TAXI RANK BETWEEN MANGO ROAD AND DELFT MAIN ROAD, LEFT INTO DELFT

MAIN ROAD, TURN LEFT INTO SHEFFIELD ROAD, TURN RIGHT INTO LANSDOWNE ROAD TO

WETTON CIRCLE INTO WETTON ROAD, LEFT INTO MORON ROAD TO TAXI RANK AT WYNBERG AND RETURN AS FOLLOWS: TURN RIGHT INTO MONWOOD ROAD, TURN RIGHT TO

RUTHFIRST ROAD, TURN RIGHT TO NQWEBEBA STREET, LEFT TO NGULUBE ROAD, TURN RIGHT INTO SHEFFIELD ROAD INTO DELFT MAIN ROAD TO THE DELFT TAXI RANK. L38 LOWER CROSSROADS - WYNBERG VIA CLAREMONT

FROM THE TAXI RANK IN NGQWANGI STREET, TURN RIGHT INTO STOCK ROAD, TURN LEFT INTO LANSDOWNE ROAD, RIGHT INTO JAN SMUTS DRIVE, LEFT INTO TURFHALL ROAD, RIGHT INTO PRINCE ARTHUR ROAD, LEFT INTO LANSDOWNE ROAD WHICH BECOMES

STANHOPE ROAD, RIGHT INTO STATION ROAD TO TAXI RANK AT CLAREMONT RAILWAY STATION. FROM THE TAXI RANK IN CLAREMONT INTO NEWRY ROAD, TURN LEFT INTO MAIN ROAD, ALONG MAIN ROAD, LEFT INTO WETTON ROAD WYNBERG, ALONG WETTON ROAD, INTO OLD WETTON ROAD, RIGHT INTO THOMAS ROAD TO TAXI RANK IN WYNBERG

THE FOLLOWING CONDITIONS WILL BE IMPOSED ON THIS MINIBUS-TAXI OPERATING LICENCE IN TERMS OF SECTION 57(5) OF THE NLTA:

A) THAT THE VEHICLE LINKED TO THE OPERATING LICENCE, WHILST IN A PUBLIC TRANSPORT FACILITY IS OPERATED IN ACCORDANCE WITH THE MANAGEMENT PRACTICES AND OR REGULATIONS THAT THE MUNICIPALITY HAS PUT IN PLACE AT THE FACILITY.

B)THAT THE OPERATOR AT ALL TIMES ADHERES TO THE CODE OF CONDUCT AND MINIMUM

STANDARD CONSTITUTION AS SPECIFIED BY THE OFFICE OF THE PROVINCIAL TRANSPORT REGISTRAR.

C)THAT THE SERVICE AUTHORIZED BY THE OPERATING LICENCE IS PROVIDED ON A

DAILY BASIS. WHERE THE VEHICLE IN INOPERATIVE FOR A PERIOD OF MORE THAN A WEEK THE ONUS IS ON THE OPERATOR TO INFORM THE REGULATORY ENTITY AND THE OFFICE OF THE PROVINCIAL TRANSPORT REGISTRAR OF SUCH INACTIVITY. D)THAT THE SERVICE AUTHORIZED BY THE OPERATING LICENCE IS PROVIDED WITH A VEHICLE THAT IS AT ALL TIMES COMPLIANT WITH THE CONDITIONS OF THE NATIONAL ROAD TRAFFIC ACT (93 OF 1996) AND THE NATIONAL LAND TRANSPORT ACT (ACT 5 OF 2009). E) THAT THE SERVICE AUTHORIZED BY THE OPERATING LICENCES IS AT ALL TIMES PROVIDED IN A MANNER THAT IS SAFE FOR PASSENGERS AND THAT PASSENGERS ARE AT ALL TIMES TREATED WITH RESPECT AND DIGNITY. F) THAT PASSENGERS ARE NOT PICKED UP AT ANY OTHER MINIBUS-TAXI FACILITY OTHER THAN THOSE SPECIFIED IN THE OPERATING LICENCE. G) THAT THE OPERATOR ONLY PROVIDES MINIBUS-TAXI TYPE SERVICES ON THE ROUTE(S) AUTHORIZED BY THE OPERATING LICENCE. H) THAT THE OPERATING LICENCE ONLY BE USED IN RESPECT OF THE VEHICLE SPECIFIED THEREIN. I) THAT THE OPERATOR ONLY DISPLAYS THE LOGO OF THE ASSOCIATION HE OR SHE IS REGISTERED WITH. J) THE OPERATING LICENCE WILL BE SUMMARILY CANCELLED IN THE EVENT OF THE OPERATOR RESIGNING FROM THE ASSOCIATION WHO PROVIDED THE SUPPORT LETTER FOR THE GRANTING OF THE APPLICATION. K) IN THE EVENT OF THE OPERATOR BEING DEREGISTERED BY THE OFFICE OF THE PROVINCIAL TRANSPORT REGISTRAR, THE OPERATING LICENCE WILL BE CANCELLED IMMEDIATELY. L)THE OPERATOR MUST ENSURE THAT THE DRIVER OF THE VEHICLE SPECIFIED IN THE OPERATING LICENCE IS PROPERLY LICENCED AND HOLD THE REQUIRED PROFESSIONAL DRIVING PERMIT (PRDP). THE FOLLOWING CONDITIONS WILL BE IMPOSED ON THIS LONG DISTANCE OPERATING LICENCE IN TERMS OF SECTION 57(5) OF THE NLTA: _____ A) THAT NO ADDITIONAL FUEL TANK TO BE AFFIXED TO THE VEHICLE AND NO ADDITIONAL FUEL BE KEPT IN THE VEHICLE IN EXCESS OF THE CAPACITY OF THE NORMAL TANK (BUS AND MINIBUS-TAXI). B)THAT THE VEHICLE LINKED TO THE OPERATING LICENCE, WHILST IN A PUBLIC TRANSPORT FACILITY IS OPERATED IN ACCORDANCE WITH THE MANAGEMENT PRACTICES AND OR REGULATIONS THAT THE MUNICIPALITY HAS PUT IN PLACE AT THE FACILITY (BUS AND MINIBUS-TAXI). C)THAT THE OPERATOR AT ALL TIMES ADHERES TO THE CODE OF CONDUCT AND MINIMUM STANDARD CONSTITUTION FOR MINIBUS TAXIS AS SPECIFIED BY THE OFFICE OF THE PROVINCIAL TRANSPORT REGISTRAR (MINIBUS-TAXI). D) THAT THE SERVICE AUTHORIZED BY THE OPERATING LICENCE IS PROVIDED WITH A VEHICLE THAT IS AT ALL TIMES COMPLIANT WITH THE CONDITIONS OF THE NATIONAL ROAD TRAFFIC ACT (93 OF 1996) AND THE NATIONAL LAND TRANSPORT ACT (ACT 5 OF 2009) (BUS AND MINIBUS-TAXI). E) THAT THE SERVICE AUTHORIZED BY THE OPERATING LICENCES IS AT ALL TIMES PROVIDED IN A MANNER THAT IS SAFE FOR PASSENGERS AND THAT PASSENGERS ARE AT ALL TIMES TREATED WITH RESPECT AND DIGNITY (BUS AND MINIBUS-TAXI). F) THAT PASSENGERS ARE NOT PICKED UP AT ANY OTHER PUBLIC TRANSPORT

FACILITY

OTHER THAN THOSE SPECIFIED IN THE OPERATING LICENCE (BUS AND MINIBUS-TAXI). G) THAT THE OPERATOR ONLY PROVIDES PUBLIC TRANSPORT SERVICES ON THE ROUTE (S) AUTHORIZED BY THE OPERATING LICENCE (BUS AND MINIBUS-TAXI). H) THAT THE OPERATING LICENCE ONLY BE USED IN RESPECT OF THE VEHICLE SPECIFIED THEREIN (BUS AND MINIBUS-TAXI). I) THAT THE OPERATOR ONLY DISPLAYS THE LOGO OF THE ASSOCIATION HE OR SHE TS REGISTERED WITH (MINIBUS-TAXI). J) THE OPERATING LICENCE WILL BE SUMMARILY CANCELLED IN THE EVENT OF THE OPERATOR RESIGNING FROM THE ASSOCIATION WHO PROVIDED THE SUPPORT LETTER FOR THE GRANTING OF THE APPLICATION, BAR CASES WHERE THE OPERATOR IS CURRENTLY REGISTERED AS A NON-MEMBER (MINIBUS-TAXI). K) IN THE EVENT OF THE OPERATOR BEING DEREGISTERED BY THE OFFICE OF THE PROVINCIAL TRANSPORT REGISTRAR, THE OPERATING LICENCE WILL BE CANCELLED IMMEDIATELY (MINIBUS-TAXI). L) THE OPERATOR MUST ENSURE THAT THE DRIVER OF THE VEHICLE SPECIFIED IN THE OPERATING LICENCE IS PROPERLY LICENCED AND HOLD THE REQUIRED PROFESSIONAL DRIVING PERMIT (PRDP) (BUS AND MINIBUS-TAXI). M) THAT ON THE FORWARD JOURNEY, NO PASSENGERS ARE PICKED UP AFTER THE VEHICLE LEAVES THE LOADING POINT (RANK AT ORIGIN POINT OF JOURNEY) BAR CASES WHERE OTHER PICK UP POINTS ARE SPECIFIED IN THE OPERATING LICENCE (BUS AND MINIBUS-TAXI). N) THAT ON THE RETURN JOURNEY, NO PASSENGERS ARE LOADED ONCE THE VEHICLE LEAVES THE LOADING POINT SPECIFIED IN THE OPERATING LICENCE (B-POINT), BAR CASES WHERE OTHER PICK UP POINTS ARE SPECIFIED IN THE OPERATING LICENCE (BUS AND MINIBUS-TAXI). O)THAT THE OPERATOR AND HIS OR HER AUTHORISED EMPLOYEES ALWAYS MAINTAIN GOOD RELATIONS WITH THE GOVERNMENT DEPARTMENTS (BUS AND MINIBUS-TAXI). P) THE OPERATOR OR HIS OR HER AUTHORISED EMPLOYEES MAY NOT THREATEN OR INTIMIDATE ANY PERSON OR FELLOW OPERATORS (BUS AND MINIBUS-TAXI). O)WHERE THE OPERATOR OR HIS OR HER AUTHORISED EMPLOYEES IS INVOLVED IN VIOLENT CONFRONTATIONS, THE OPERATING LICENCE WILL BE SUMMARILY CANCELLED USING THE PROVISIONS OF SECTION 79 OF THE NLTA (BUS AND MINIBUS-TAXI). R)THE OPERATOR AND HIS OR HER AUTHORISED EMPLOYEES MAY NOT DISRUPT ANY GOVERNMENT MEETINGS (BUS AND MINIBUS-TAXI). GENERIC CONDITIONS ------A)A DUPLICATE ORIGINAL OPERATING LICENCE MARKED "FOR THE FILE" HAS BEEN ISSUED FOR THE SAME VEHICLE. THE SERIAL NUMBER OF THIS FACE VALUE DOCUMENT IS 3440077. THIS DUPLICATE DOCUMENT MUST BE KEPT IN A SAFE PLACE ΒY THE OPERATOR (NOT IN THE VEHICLE) AND CANNOT BE USED TO PROVIDE ANY FORM OF PUBLIC TRANSPORT SERVICE. B)WHERE THE ORIGINAL OPERATING LICENCE "MARKED FOR THE VEHICLE" IS LOST OR DAMAGED, THE HOLDER MUST IMMEDIATELY APPLY FOR A DUPLICATE OPERATING LICENCE. THE DUPLICATE ORIGINAL OPERATING LICENCE MARKED "FOR THE FILE" MAY HOWEVER BE USED BY THE OPERATOR DURING COURT CASES TO SHOW THAT THE VEHICLE IS LINKED TO A VALID OPERATING LICENCE.

C)WHERE THE DUPLICATE ORIGINAL OPERATING LICENCE MARKED "FOR THE FILE" IS

ROAD

USED TO PROVIDE A PUBLIC TRANSPORT SERVICE WITH A VEHICLE NOT SPECIFIED THEREIN (DIFFERENT REGISTRATION, CHASSIS OR ENGINE NUMBER), THE OPERATING LICENCE WILL BE SUMMARILY WITHDRAWN USING THE PROVISIONS OF SECTION 79 OF THE NATIONAL LAND TRANSPORT ACT (ACT NO.5 OF 2009). IN SUCH CASES, THE OPERATOR WILL HAVE TO SURRENDER BOTH ORIGINAL OPERATING LICENCES AS WELL AS DISTINGUISHING MARKS RELATING TO THE SERVICE. ADDITIONAL ROUTES _____ 397.GUGULETU - WYNBERG FROM TAXI RANK IN GUGULETU INTO NY 1, ALONG NY 1 TO LANSDOWNE ROAD, AROUND WETTON CIRCLE, INTO WETTON ROAD, ALONG WETTON ROAD, OVER ROSMEAD AVE, LEFT INTO MORON ROAD TO TAXI RANK IN WYNBERG AND RETURN AS FOLLOWS: INTO CHURCH STREET, RIGHT INTO EGHAM ROAD, RIGHT INTO WETTON ROAD, AROUND WETTON CIRCLE, INTO LANSDOWNE ROAD, INTO NY 1. 161.NYANGA - PHILIPPI - LOWER CROSS ROADS -----FROM NYANGA TAXI RANK, LEFT INTO EMMS DRIVE, WHICH BECOMES NQWEBEBE ROAD, RIGHT INTO INGULUBE ROAD, RIGHT INTO SHELVIT ROAD, LEFT INTO GUNFLOWER ROAD TO THE TEMPORAL TAXI RANK NEXT TO THE POLICE STATION AND RETURN. I62.GUGULETU - NYANGA _____ FROM EYONA TAXI RANK, INTO NY1 LEFT INTO NY3, RIGHT INTO EMMS DRIVE TO THE NYANGA TAXI RANK AND RETURN. 163.GUGULETU - PHILIPPI - LOWER CROSS ROADS ------FROM GUGULETU EYONA TAXI RANK, LEFT INTO NY1, LEFT INTO LANSDOWNE ROAD, RIGHT INTO MOWOOD ROAD, RIGHT INTO RUTH FIRST ROAD, RIGHT INTO NOWEBEBA, RIGHT INTO INGULUBE ROAD RIGHT INTO SHELVIT ROAD, LEFT INTO GUNFLOWER ROAD. TO THE TEMPORAL RANK NEXT TO THE POLICE STATION AND RETURN. L36.PHILIPPI - WYNBERG FROM PHILLIPI STATION, INTO NGULUBE ROAD, LEFT INTO LANSDOWNE ROAD TO WETTON CIRCLE ALONG WETTON ROAD, LEFT INTO MORON ROAD TO TAXI RANK AT WYNBERG AND RETURN AS FOLLOWS: RIGHT INTO CHURCH STREET, RIGHT INTO EGHAM, RIGHT INTO WETTON ROAD, ALONG WETTON ROAD TO WETTON CIRCLE INTO LANSDOWNE ROAD, RIGHT INTO MONWOOD ROAD, TURN RIGHT TO RUTHFIRST ROAD, TURN RIGHT ΤO NQWEBEBA STREET, LEFT TO NGULUBE ROAD, TURN LEFT TO NGQWANGI ROAD, TURN LEFT TO NTLOYIYA ROAD, TURN LEFT INTO SYMPHONY WAY, TURN LEFT INTO NGULUBE ROAD TO PHILLIPI TAXI RANK. C12.PHILIPPI - CLAREMONT -------FROM PHILLIPI STATION, INTO NGULUBE ROAD, LEFT INTO LANSDOWNE ROAD, RIGHT INTO JAN SMUTS DRIVE, LEFT INTO TURFHALL ROAD, RIGHT INTO PRINCE ARTHUR

ROAD, LEFT INTO LANSDOWNE ROAD, INTO STANHOPE ROAD, RIGHT INTO STATION

TO TAXI RANK AT CLAREMONT RAILWAY STATION CLAREMONT AND RETURN ALONG THE SAME ROUTE. C60.NYANGA - MATATIELE _____ FROM THE TAXI RANK IN NYANGA, INTO SITHANDDATU DRIVE, LEFT INTO ZWELITSHA DRIVE, LEFT INTO MILLER ROAD, RIGHT INTO OWEN ROAD, RIGHT INTO KLIPFONTEIN ROAD, LEFT INTO QUARRY ROAD, RIGHT INTO SETTLERS WAY (N2), LEFT ONTO R300, RIGHT ONTO N1, ALONG N1 TO HANOVER, LEFT ONTO N10 TO MIDDELBURG, LEFT ONTO R58 TO MATATIELE AND RETURN ALONG THE SAME ROUTE. Q4.SUBURBAN BLISS - WYNBERG _____ FROM SUBURBAN BLISS TAXI RANK RIGHT ONTO DELFT MAIN ROAD, WHICH BECOMES SYMPHONY WAY, RIGHT INTO LANSDOWNE ROAD AROUND WETTON CIRCLE INTO WETTON ROAD, LEFT INTO MOROM ROAD, LEFT INTO THOMAS ROAD TO WYNBERG TAXI RANK AND RETURN ALONG THE SAME ROUTE. 05.SUBURBAN BLISS - CLAREMONT FROM SUBURBAN BLISS TAXI RANK ONTO DELFT MAIN ROAD, WHICH BECOMES SYMPHONY WAY, RIGHT INTO LANSDOWNE ROAD, PROCEED ALONG LANSDOWNE ROAD, TURN RIGHT INTO JAN SMUTS DRIVE, THEN LEFT INTO TURFHALL ROAD, THEN RIGHT INTO PRINCE ARTHUR, THEN LEFT INTO LANSDOWNE, THEN RIGHT INTO FIRST AVENUE TO CLAREMONT TAXI RANK AND RETURN ALONG THE SAME ROUTE. 196.NYANGA - GAUTENG _____ FROM NYANGA TAXI RANK, TURN RIGHT INTO EMM'S DRIVE, TURN RIGHT INTO TERMINUS ROAD, TURN LEFT INTO NTLANGANISO ROAD PROCEED STRAIGHT INTO M22, TURN RIGHT INTO R300, TURN RIGHT INTO N1 PAARL, INTO HUGUENOT TUNNEL INTO WORCESTER, INTO TOUWS RIVER, INTO N1 LAINGSBURG, INTO N1 BEAUFORT WEST, INTO N1 THREE SISTERS, TURN LEFT INTO N12 VICTORIA WEST, INTO N12 BRITS TOWN, INTO N12 HOPE TOWN, INTO N12 KIMBERLEY, INTO N12 WARRENTON, INTO CARLTONVILLE, TURN RIGHT INTO M1 PROCEED STRAIGHT INTO SMITH STREET, TURN RIGHT INTO WANDERES STREET TO TAXI RANK IN GAUTENG AND RETURN. 197.NYANGA - GAUTENG ------FROM NYANGA TAXI RANK, TURN RIGHT INTO EMM'S DRIVE, TURN RIGHT INTO TERMINUS ROAD, TURN LEFT INTO NTLANGANISO ROAD, PROCEED STRAIGHT INTO M22. TURN RIGHT INTO R300, TURN RIGHT INTO N1 PAARL, INTO HUGUENOT TUNNEL, INTO WORCESTER INTO TOUWS RIVER INTO N1 LAINGSBURG, INTO N1 BEAUFORT WEST, INTO N1 THEE SISTERS, INTO N1 RICHMOND, INTO HANOVER INTO COLESBURG, TURN LEFT INTO N1 INTO BLOEMFONTEIN, TURN RIGHT INTO CHURCH STREET, PROCEED STRAIGHT INTO TAXI RANK IN BLOEMFONTEIN DROP-OFF BACK INTO CHURCH STREET, TURN RIGHT INTO N1 INTO N5 INTO WINBURG, TURN LEFT INTO N1 INTO VENTERSBURG, INTO KROONSTAD N1, INTO THE TOLLGATE INTO SMITH STREET AND RETURN RIGHT INTO WANDERES STREET TO TAXI RANK IN GAUTENG AND RETURN.

OP.8230221. (2) LINKS JACK J ID NO 4205245058087. (3) DISTRICT: WYNBERG. POSTAL ADDRESS: 113 ROOIHOUT STRAAT, BONTEHEUWEL, 7764. (4) NEW APPLICATION. (5) 1 X 15 PASSENGERS. (6) THE CONVEYANCE OF TAXI PASSENGERS. (7) AUTHORITY: 21 BONTEHEUWEL - MOWBRAY _____ FROM TAXI RANK AT BONTEHEUWEL CIVIC CENTRE IN BLUEGUM STREET BONTEHEUWEL, RIGHT INTO JAKKELSVLEI ROAD, RIGHT INTO BONTEHEUWEL AVENUE, ALONG BONTEHEUWEL AVENUE, LEFT INTO BLUEGUM STREET, RIGHT INTO VANGUARD DRIVE ALONG VANGUARD DRIVE, RIGHT INTO KLIPFONTEIN ROAD, WHICH BECOMES DURBAN ROAD TO TAXI RANK AT MOWBRAY RAILWAY STATION MOWBRAY AND RETURN. 33 BONTEHEUWEL - CAPE TOWN _____ FROM TAXI RANK IN BONTEHEUWEL, ALONG VANGUARD DRIVE, RIGHT INTO KLIPFONTEIN ROAD ALONG KLIPFONTEIN ROAD, WHICH BECOMES DURBAN ROAD MOWBRAY, RIGHT INTO MAIN ROAD, WHICH BEDCOMES VICTORIA ROAD, WHICH BECOMES SIR LOWRY ROAD, RIGHT INTO OSWALD PIROW ROAD, LEFT INTO TOP DECK CAPE TOWN RAILWAY STATION AND RETURN. 136 BONTEHEUWEL - ATHLONE _____ FROM TAXI RANK AT BONTEHEUWEL CIVIC CENTRE IN BLUEGUM STREET BONTEHEUWEL, RIGHT INTO JAKKELSVLEI ROAD, RIGHT INTO BONTEHEUWEL AVENUE, LEFT INTO BLUEGUM STREET RIGHT, INTO VANGUARD DRIVE ALONG VANGUARD DRIVE, RIGHT INTO KLIPFONTEIN ROAD, LEFT INTO TAXI RANK AT ATHLONE AND RETURN. 341 BONTEHEUWEL - CAPE TOWN _____ FROM TAXI RANK IN HONEYSUCKLE ROAD BONTEHEUWEL, LEFT INTO JAKKELSVLEI AVENUE, RIGHT INTO BONTEHEUWEL AVENUE, ALONG BONTHEUWEL AVENUE, LEFT INTO BLUEGUM STREET RIGHT, INTO VANGUARD DRIVE, RIGHT INTO KLIPFONTEIN ROAD WHICH BECOMES DURBAN ROAD MOWBRAY RIGHT INTO MAIN ROAD ALONG MAIN ROAD WHICH BECOMES VICTORIA ROAD WHICH BECOMES SIR LOWRY ROAD RIGHT INTO OSWALD PIROW ROAD LEFT INTO TOP DECK, CAPE TOWN RAILWAY STATION AN RETURN. 528 BONTEHEUWEL - CAPE TOWN _____ FROM BONTEHEUWEL TAXI RANK BONTEHEUWEL, INTO BLUEGUM STREET, RIGHT INTO HONEYSUCKLE ROAD, LEFT INTO JAKKELSVLEI AVENUE, RIGHT INTO BONTEHEUWEL AVENUE, ALONG BONTEHEUWEL AVENUE, LEFT INTO BLUEGUM STREET, LEFT INTO VANGUARD DRIVE, RIGHT ONTO N2, ALONG N2 ONTO EASTERN BOULEVARD, ALONG EASTERN BOULEVARD, LEFT INTO HERTZOG BOULEVARD, LEFT INTO OSWALD PIROW STREET, RIGHT INTO TOP DECK CAPE TOWN RAILWAY STATION, CAPE TOWN. 529 BONTEHEUWEL - MOWBRAY _____ FROM BONTEHEUWEL TAXI RANK BONTEHEUWEL, INTO BLUEGUM STREET, RIGHT INTO HONEYSUCKLE ROAD, LEFT INTO JAKKELSVLEI AVENUE, RIGHT INTO BONTEHEUWEL AVENUE, ALONG BONTEHEUWEL AVENUE, LEFT INTO BLUEGUM STREET, LEFT INTO VANGUARD DRIVE, ALONG VANGUARD DRIVE, RIGHT ONTO N2, ALONG N2, LEFT AT MOWBRAY OFF RAMP, LEFT INO MAIN ROAD, RIGHT INTO MOWBRAY TAXI RANK TO DROPP-OFF AND RETURN. 530 BONTEHEUWEL - ATHLONE _____ FROM BONTEHEUWEL TAXI RANK BONTEHEUWEL, INTO BLUEGUM STREET, RIGHT INTO HONEYSUCKLE ROAD, LEFT INTO JAKKELSVLEI AVENUE, RIGHT INTO BONTEHEUWEL

AVENUE, ALONG BONTEHEUWEL AVENUE, LEFT INTO VANGUARD DRIVE, ALONG VANGUARD DRIVE, RIGHT ONTO N2, ALONG N2, LEFT ONTO JAN SMUTS DRIVE, RIGHT INTO KLIPFONTEIN ROAD LEFT INTO LOWER KLIPFONTEIN ROAD, RIGHT INTO LIDDLE STREET TO ATHLONE TAXI RANK ATHLONE DROP-OFF AND RETURN. OP.8231139. (2) ALNOOR ORPHANAGE ID NO 028544. (3) DISTRICT: CAPE TOWN. POSTAL ADDRESS: 15 MELBOURNE ROAD, WOODSTOCK, WOODSTOCK, 7925. (4) NEW APPLICATION. (5) 1 X 14 PASSENGERS. (6) THE CONVEYANCE OF OTHER. (7) AUTHORITY: CHARTER SERVICE _____ FROM PICK UP POINTS WITHIN A RADIUS OF 35 KILOMETERS FROM PLACE OF BUSINESS SITUATED AT 15 MELBOURNE ROAD WOODSTOCK, TO POINTS WITHIN THE RSA AND RETURN. OP.8233578. (2) SALIE EREFAAN E ID NO 7212245530088. (3) DISTRICT: WYNBERG. POSTAL ADDRESS: 9B BURWOOD ROAD, CRAWFORD, 7764. (4) NEW APPLICATION. (5) 1 X 4 PASSENGERS. (6) THE CONVEYANCE OF OTHER. (7) AUTHORITY: TOURIST SERVICE _____ FROM PLACE OF RESIDENCE TO PLACES WITHIN THE RSA AND RETURN. OP.8233579. (2) SALIE EREFAAN E ID NO 7212245530088. (3) DISTRICT: WYNBERG. POSTAL ADDRESS: 9B BURWOOD ROAD, CRAWFORD, 7764. (4) NEW APPLICATION. (5) 1 X 4 PASSENGERS. (6) THE CONVEYANCE OF OTHER. (7) AUTHORITY: TOURIST SERVICE _____ FROM PLACE OF RESIDENCE TO PLACES WITHIN THE RSA AND RETURN. OP.8234525. (2) ZIHLANGU MLANDEKI WELCOME MW ID NO 6409225844080. (3) DISTRICT: WYNBERG. POSTAL ADDRESS: N12 SITE B, KHAYELITSHA, 7784. (4) NEW APPLICATION. (5) 1 X 4 PASSENGERS. (6) THE CONVEYANCE OF OTHER. (7) AUTHORITY: METERED TAXI PASSENGERS _____ PASSENGERS AND THEIR PERSONAL EFFECTS FROM POINTS WITHIN A PICK UP RADIUS OF 15 KILOMETERS FROM BASE AT PLACE OF BUSINESS SITUATED AT N12 SITE B, KHAYELITSHA TO POINTS WITHIN A 35 KM RADIUS AND RETURN. TARIFF _____ START (FLAG FALL).....R2,00 FOR EACH KILOMETER.....R10,00 WAITING TIME: FOR EVERY HOUR WAITING TIMER48,00 (ONLY TO BE CHARGE WHEN THE HIRER REQUEST THE TAXI TO WAIT) LUGGAGE: FOR THE FIRST 25 KILOGRAMS.....NO CHARGE EVERY EXTRA 25 KILOGRAMS OR PART THEREOF.....R1,00 OP.8235179. (2) GOUWS SHAUN JOHANNES SJ ID NO 8105305077082. (3) DISTRICT: PAARL. POSTAL ADDRESS: 41 DEBORAH STREET, GROENHEUWEL, PAARL, 7646. (4) NEW APPLICATION. (5) 1 X 15 PASSENGERS. (6) THE CONVEYANCE OF ORGANISED PARTIES. (7) AUTHORITY: CHARTER SERVICE: _____

FROM PICK UP POINTS SITUATED WITHIN A RADIUS OF 35KM FROM PLACE OF BUSINESS SITUATED AT NO.41 DEBORAH STREET GROEN HEUWEL PAARL TO POINTS WITHIN THE RSA AND RETURN. OP.8235464. (2) QHUZA MBONISI M ID NO 5403055752084. (3) DISTRICT: WYNBERG. POSTAL ADDRESS: 40026 BANINZI STREET, MACASSAR, KHAYELITSHA, 7784. (4) NEW APPLICATION(LATE RENEWAL). (5) 1 X 15 PASSENGERS. (6) THE CONVEYANCE OF TAXI PASSENGERS. (7) AUTHORITY: 132 KHAYELITSHA - BELLVILLE _____ FROM TAXI RANK AT KHAYELITSHA, LEFT AT TRAFFIC SIGNAL, LEFT ONTO N2, PROCEED ALONG N2, LEFT AT R300 OFF-RAMP, ALONG R300 TOWARDS BELLVILLE, LEFT AT KUILSRIVER / BELLVILLE OFF-RAMP, LEFT INTO STRAND STREET, WHICH BECOMES VOORTREKKER ROAD BELLVILLE, LEFT INTO MODDERDAM ROAD, RIGHT INTO BELRAIL ROAD TO BELLVILLE TAXI RANK BELLVILLE AND RETURN ALONG THE SAME ROUTE. E79 KUWAIT - HARARE FROM TAXI RANK IN SITE C KUWAIT, LEFT INTO SOLOMON TSHUKU STREET, LEFT INTO MAPHONGWANA AVE, RIGHT INTO LANSDOWNE ROAD, INTO LUZUKO AND DRIFTSAND, INTO OLD FAURE ROAD, BACK INTO LANSDOWNE ROAD, RIGHT INTO MEW WAY, LEFT INTO PAMA ROAD, RIGHT INTO KUSANA ROAD, RIGHT INTO MAKABENI ROAD, LEFT INTO SPINE ROAD, LEFT INTO NTLAZANE ROAD, RIGHT INTO STEVE BIKO ROAD, LEFT INTO BUKWAYO ROAD, RIGHT INTO NCUMO ROAD, RIGHT INTO FUNZA STREET, INTO KUYASA, INTO WALTER SISULU ROAD, INTO MAKAYA OSCAR MPETHA, INTO TAMBO ROAD, INTO BATANDWA NDONDO ROAD TO HARARE AND RETURN ALONG THE SAME ROUTE. E80 KUWAIT - MAKAZA _____ FROM TAXI RANK IN SITE C KUWAIT, LEFT INTO SOLOMON TSHUKU STREET, LEFT TNTO MAPHONGWANA AVE, RIGHT INTO LANSDOWNE ROAD, INTO LUZUKO AND DRIFTSAND, INTO OLD FAURE ROAD, BACK INTO LANSDOWNE ROAD, RIGHT INTO MEW WAY, LEFT INTO PAMA ROAD, RIGHT INTO KUSANA ROAD, RIGHT INTO MAKABENI ROAD, LEFT INTO SPINE ROAD, INTO LWANDLE DRIVE, INTO ALBERTINA SISULU, INTO MONGEZI ROAD, INTO LAWULO, RIGHT INTO LANSDOWNE ROAD, INTO TUTUAVE, RIGHT INTO LINDELA ROAD TO MAKAZA AND RETURN ALONG THE SAME ROUTE. E81 KUWAIT - MACASSAR _____ FROM TAXI RANK IN SITE C KUWAIT, RIGHT INTO SOLOMON TSHUKU STREET, LEFT INTO LANSDOWNE ROAD, RIGHT INTO MEW WAY, LEFT INTO PAMA ROAD, LEFT INTO BONGA DRIVE (M45), INTO SULANI DRIVE, INTO NYATHI AVE, INTO LANSDOWNE ROAD, RIGHT INTO FUKUTHA ROAD, INTO CEKECHA ROAD TO MACASSAR AND RETURN ALONG THE SAME ROUTE. OP.8235961. (2) MDUTYULWA MBUYISELO LUCAS ML ID NO 6303205466081. (3) DISTRICT: WYNBERG. POSTAL ADDRESS: 11 MENDALSON ROAD, MANDALAY, MANDALAY, 7785. (4) NEW APPLICATION. (5) 1 X 15 PASSENGERS. (6) THE CONVEYANCE OF ORGANISED PARTIES. (7) AUTHORITY:

CHARTER SERVICE:

FROM PICK UP POINTS SITUATED WITHIN A RADIUS OF 35KM FROM PLACE OF BUSINESS SITUATED AT NO. EXT 23795-17 MOSES KOTANE CRESCENT KHAYELITSHA TO POINTS WITHIN THE RSA AND RETURN. OP.8235967. (2) DANA NOYOKO VIVIAN NV ID NO 5409270384082. (3) DISTRICT: WYNBERG. POSTAL ADDRESS: 2810 KABO STREET, OLD CROSSROADS, NYANGA, 7750. (4) NEW APPLICATION. (5) 1 X 15 PASSENGERS. (6) THE CONVEYANCE OF ORGANISED PARTIES. (7) AUTHORITY: CHARTER SERVICE: _____ FROM PICK UP POINTS SITUATED WITHIN A RADIUS OF 35KM FROM PLACE OF BUSINESS SITUATED AT NO.2810 KABO STREET, OLD CROSS ROADS, NYANGA TO POINTS WITHIN THE RSA AND RETURN. OP.8236077. (2) SASA NM NM ID NO 6009260825083. (3) DISTRICT: KUILSRIVIER. POSTAL ADDRESS: NO 20 CEDAR ROAD, FOREST VILLAGE, BLUE DOWNS, 7100 C/O CODETA - KHAYELITSHA CODETA KUWAIT RANK; SOLOMON, TSHUKU AVE; TRUST FUND OFFICE, SITE C; KHAYELITSHA, 7784. (4) NEW APPLICATION. (5) 1 X 14 PASSENGERS. (6) THE CONVEYANCE OF ORGANISED PARTIES. (7) AUTHORITY: CHARTER SERVICE: _____ FROM PICK UP POINTS WITH A RADIUS OF 20KM FROM PLACE OF RESIDENCE AT 20 CEDAR ROAD FOREST VILLAGE, BLUEDOWNS TO POINTS IN THE RSA AND RETURN.. OP.8236079. (2) SASA NM NM ID NO 6009260825083. (3) DISTRICT: KUILSRIVIER. POSTAL ADDRESS: NO 20 CEDAR ROAD, FOREST VILLAGE, BLUE DOWNS, 7100 C/O CODETA - KHAYELITSHA CODETA KUWAIT RANK; SOLOMON, TSHUKU AVE; TRUST FUND OFFICE, SITE C; KHAYELITSHA, 7784. (4) NEW APPLICATION. (5) 1 X 14 PASSENGERS. (6) THE CONVEYANCE OF ORGANISED PARTIES. (7) AUTHORITY: CHARTER SERVICE: _____ FROM PICK UP POINTS WITH A RADIUS OF 20KM FRO PLACE OF RESIDENCE AT 20 CEDAR ROAD FOREST VILLAGE, BLUEDOWNS TO POINTS IN THE RSA AND RETURN. OP.8236096. (2) ZIEGERS ZELDA CHARMAIN ZC ID NO 6303050042086. (3) DISTRICT: STRAND. POSTAL ADDRESS: PO BOX 240, STRAND, CAPE TOWN, 7139. (4) NEW APPLICATION. (5) 1 X 14 PASSENGERS. (6) THE CONVEYANCE OF OTHER. (7) AUTHORITY: CHARTER SERVICE; -_____ FROM PLACE OF BUSINESS WITH A RADIUS OF 35 KM TO POINTS WITHIN THE RSA AND RETURN. SCHOLAR TRANSPORT:-------CONVEYANCE OF TEMPERANCE TOWN SCHLARS, LORETO PRIMARY SCHOOL, HENDRIK LOUW PRIMARY SCHOOL FROM THEIR RESIDENCES TO THEIR RESPECTIVE SCHOOLS AND RETURN. AS PER TIME TABLE:-MORNING:- 06H45 - 08H15 AFTERNOON: - 12H30 - 15H15

OP.8236185. (2) NOLITA PORTIA MKHWIBISO NP ID NO 6409040846088. (3) DISTRICT: CALEDON. POSTAL ADDRESS: P O BOX 275, BOTRIVIER, 7185. (4) NEW APPLICATION. (5) 1 X 15 PASSENGERS. (6) THE CONVEYANCE OF ORGANISED PARTIES. (7) AUTHORITY: CHARTER SERVICE: _____ FROM PICK UP POINTS SITUATED WITHIN A RADIUS OF 35KM FROM PLACE OF BUSINESS SITUATED AT P.O. BOX 275, BOTRIVIER 7185 TO POINTS WITHIN THE RSA AND RETURN. OP.8236191. (2) TASRIET MOGAMAT ZAID MZ ID NO 5906155857082. (3) DISTRICT: CAPE TOWN. POSTAL ADDRESS: 25 LEVER STREET, WALMER ESTATE, 7925. (4) NEW APPLICATION (L/RENEWAL). (5) 1 X 15 PASSENGERS. (6) THE CONVEYANCE OF TAXI PASSENGERS. (7) AUTHORITY: 36 CAPE TOWN - HEIDEVELD _____ FROM TAXI RANK AT TOP DECK CAPE TOWN RAILWAY STATION, LEFT INTO OSWALD PIROW ROAD, RIGHT INTO EASTERN BOULEVARD, INTO SETTLERS WAY, ALONG SETTLERS WAY TO HEIDEVELD TURN-OFF, RIGHT INTO MODDERDAM ROAD, ALONG MODDERDAM ROAD, RIGHT INTO ASCENTION ROAD, RIGHT INTO HEIDEVELD ROAD TO TAXI RANK AT HEIDEVELD AND RETURN ALONG THE SAME ROUTE SUBJECT TO THE CONDITION THAT NO PASSENGERS ARE PICKED-UP WITHIN A 400M RADIUS OF ANY TAXI RANK IN HEIDEVELD 448 CAPE TOWN STATION DECK - MANENBERG _____ FROM TOP DECK CAPE TOWN RAILWAY STATION CAPE TOWN, LEFT INTO OSWALD PIROW, RIGHT INTO EASTERN BOULEVARD, INTO SETTLERS WAY, LEFT INTO MODDERDAM ROAD. RIGHT INTO DUINEFONTEIN ROAD, RIGHT INTO JORDAAN STREET, LEFT INTO RUIMTE ROAD, RIGHT INTO MANENBERG AVENUE, INTO GEORGE STREET MANENBERG AND RETURN AS FOLLOWS: GEORGE STREET, INTO MANENBERG AVENUE, LEFT INTO RUIMTE ROAD, RIGHT INTO JORDAAN STREET, LEFT INTO DUINEFONTEIN ROAD, LEFT INTO KLIPFONTEIN ROAD WHICH BECOMES DURBAN ROAD MOWBRAY, RIGHT INTO MAIN ROAD M4, ALONG MAIN ROAD THROUGH OBSERVATORY, SALT RIVER, WOODSTOCK, INTO SIR LOWRY ROAD, RIGHT INTO OSWALD PIROW, LEFT INTO TOP DECK CAPE TOWN RAILWAY STATION CAPE TOWN SUBJECT TO THE CONDITION THAT NO PASSENGERS ARE PICKED-UP WITHIN A RADIUS OF 400M OF ANY TAXI RANK IN MANENBERG 449 CAPE TOWN STATION DECK - MANENBERG _____ FROM TOP DECK CAPE TOWN RAILWAY STATION CAPE TOWN, LEFT INTO OSWALD PIROW, RIGHT INTO EASTERN BOULEVARD, INTO SETTLERS WAY, LEFT INTO M5 FREEWAY, LEFT INTO RONDEBOSCH / RED CROSS TURN OFF WHICH BECOMES KLIPFONTEIN ROAD, ALONG KLIPFONTEIN ROAD THROUGH ATHLONE, GATESVILLE, RIGHT INTO DUINEFONTIEN ROAD, RIGHT INTO JORDAAN STREET, LEFT INTO RUIMTE ROAD, RIGHT INTO MANENBERG AVENUE, INTO GEORGE STREET, MANENBERG AND RETURN AS FOLLOWS: GEORGE STREET, INTO MANENBERG AVENUE, LEFT INTO DUINEFONTEIN ROAD, LEFT INTO KLIPFONTEIN ROAD, ALONG KLIPFONTEIN ROAD WHICH BECOMES DURBAN ROAD

MOWBRAY, RIGHT INTO MAIN ROAD M4, ALONG MAIN ROAD THROUGH OBSERVATORY, SALT RIVER, WOODSTOCK , INTO SIR LOWRY ROAD, RIGHT INTO OSWALD PIROW, LEFT INTO TOP DECK CAPE TOWN RAILWAY STATION CAPE TOWN SUBJECT TO THE CONDITION THAT PASSENGERS ARE PICKED-UP WITHIN A RADIUS OF 400M OF ANY TAXI RANK IN MANENBERG. 603 CAPE TOWN - BONTEHEUWEL _____ FROM TAXI RANK AT TOP DECK CAPE TOWN RAILWAY STATION CAPE TOWN, LEFT INTO OSWALD PIROW ROAD, RIGHT INTO HERTZOG BOULEVARD WHICH BECOMES EASTERN BOULEVARD, INTO N2, ALONG N2, LEFT INTO VANGUARD DRIVE, RIGHT INTO BLUEGUM STREET, RIGHT INTO BONTEHEUWEL AVE, ALONG BONTEHEUWEL AVE, RIGHT INTO JAKKELSVLEI AVE, BONTEHEUWEL AND RETURN ALONG THE SAME ROUTE SUBJECT TO THE CONDITION THAT NO PASSENGERS ARE PICKED UP IN BONTEHEUWEL. A01 CAPE TOWN - BONTEHEUWEL THE CONVEYANCE OF TAXI PASSENGERS AND THEIR PERSONAL EFFECTS FROM TAXI RANK AT TOP DECK CAPE TOWN RAILWAY STATION CAPE TOWM, LEFT INTO OSWALD PIROW ROAD, RIGHT INTO EASTERN BOULVAER INTO SETTLERS WAY WHICH BECOMES N2, ALONG N2, LEFT INTO BONTEHEUWEL AVE, LEFT INTO JAKKALSVLEI ROAD BONTEHEUWEL AND RETURN AS FOLLOWS: RIGHT INTO HONEYSUCKLE ROAD, RIGHT INTO BLUEGUM STREET, LEFT INTO VANGUARD DRIVE, RIGHT INTO KLIPFONTEIN ROAD, ALONG KLIPFONTEIN ROAD WHICH BECOMES DURBAN ROAD, RIGHT INTO MAIN ROAD MOWBRAY, ALONG MAIN ROAD WHICH BECOMES VICTORIA ROAD, INTO SIR LOWRY ROAD, RIGHT INTO OSWALD PIRON STREET, LEFT INTO TOP DECK. CAPE TOWN - BONTEHEUWEL A2 FROM TAXI RANK AT TOP DECK CAPE TOWN RAILWAY STATION CAPE TOWN, RIGHT τητο OSWALD PIROW STREET, LEFT INTO SIR LOWRY ROAD, INTO VICTORIA ROAD WHICH BECOMES MAIN ROAD, LEFT ONTO SETTLERS WAY, LEFT ONTO BLACK RIVER PARK WAY, LEFT INTO KLIPFONTEIN ROAD, ALONG KLIPFONTEIN ROAD, LEFT INTO VANGUARD DRIVE, RIGHT INTO BLUEGUM STREET, RIGHT INTO BONTEHEUWEL AVE, RIGHT INTO JAKKALSVLEI ROAD BONTEHEUWEL AND RETURN AS FOLLOWS: LEFT INTO VANGUARD DRIVE, RIGHT INTO KLIPFONTEIN, RIGHT INTO BLACK RIVER PARK WAY, ONTO M5, LEFT ONTO N2, LEFT ONTO MOWBRAY OFF-RAMP, RIGHT INTO MAIN ROAD WHICH BECOMES VICTORIA ROAD, INTO SIR LOWRY ROAD, RIGHT INTO OSWALD PIROW STREET, LEFT INTO TOP DECK CAPE TOWN RAILWAY STATION CAPE TOWN SUBJECT TO THE CONDITION THAT NO PASSENGERS ARE PICKED-UP IN BONTEHEUWEL. LEFT INTO VANGUARD DRIVE, RIGHT INTO KLIPFONTEIN ROAD, RIGHT INTO BLACK RIVER PARK, ONTO M5, LEFT ONTO N2, LEFT ONTO MOWBRAY OFF-RAMP, RIGHT INTO MAIN ROAD WHICH BECOMES VICTORIA ROAD, INTO SIR LOWRY ROAD, RIGHT INTO OSWALD PIROW STREET, LEFT INTO TOP DECK CAPE TOWN RAILWAL STATION CAPE TOWN. CAPE TOWN TO HEIDEVELD C63 _____ THE CONVEYANCE OF TAXI PASSENGERS AND THEIR PERSONAL EFFECTS FROM TAXI RANK AT TOP DECK CAPE TOWN RAILWAY STATION CAPE TOWN, LEFT INTO OSWALD PIROW STREET, RIGHT INTO EASTERN BOULEVARD, INTO SETTLERS WAY, LEFT AT ATHLONE POWER STATION OFF-RAMP, INTO JAN SMUTS DRIVE, LEFT INTO

KLIPFONTEIN ROAD, LEFT INTO CALENDULA STREET, RIGHT INTO DR ABDURAGHMAN

AVE, INTO CORNFLOWER STREET, INTO BLOSSOM STREET, LEFT INTO KLIPFONTEIN ROAD, ALONG KLIPFONTEIN ROAD, LEFT INTO 5TH AVE, RIGHT INTO HEIDEVELD ROAD, RIGHT INTO ASCENSION ROAD, ACROSS DUINEFONTEIN ROAD, INTO BAMBOES STREET, RIGHT INTO LAINGSBURG ROAD, LEFT INTO JONKERSHOEK ROAD HEIDEVELD AND RETURN ALONG THE SAME ROUTE SUBJECT TO THE CONDITION THAT NO PASSENGERS ARE PICKED UP WITHIN A 400M RADIUS OF ANY RANK IN HEIDEVELD. 10 NO PASSENGERS ARE PICKED UP AT ANY RANK IN BRIDGETOWN. NO PICKING UP OF PASSENGERS WITHIN A 400 METRE RADIUS ANY TAXI RANK IN HEIDEVELD. C64 CAPE TOWN - BRIDGETOWN ------FROM TAXI RANK AT TOP DECK CAPE TOWN RAILWAY STATION CAPE TOWN, LEFT INTO OSWALD PIROW STREET, RIGHT INTO EASTERN BOULEVARD, INTO SETTLERS WAY, LEFT AT ATHLONE POWER STATION OFF-RAMP, INTO JAN SMUTS DRIVE, LEFT INTO ELAND STREET, RIGHT INTO PROTEA STREET, LEFT INTO DR ABDURAGHMAN AVE, RIGHT INTO CROSS STREET, LEFT INTO SPRINGBOK STREET, LEFT INTO HICKORY STREET, RIGHT INTO DR ABDURAGHMAN AVE,, INTO CORNFLOWER STREET, INTO BLOSSOM STREET, TNTO KLIPFONTEIN STREET TO BRIDGETOWN AND RETURN ALONG THE SAME ROUTE SUBJECT ТО THE CONDITION THAT NO PASSENGERS ARE PICKED UP WITHIN A RADIUS OF 400M AT ANY TAXI RANK IN BRIDGETOWN. 12 CAPE TOWN RAILWAY STATION. SUBJECT TO THAT NO PASSENGERS ARE PICKED UP ON ANY RANK IN BRIDGTOWN. C65 STATION DECK - BRIDGETOWN _____ FROM TAXI RANK AT TOP DECK CAPE TOWN RAILWAY STATION CAPE TOWN, LEFT INTO OSWALD PIROW STREET, RIGHT INTO EASTERN BOULEVARD, INTO SETTLERS WAY, LEFT AT ATHLONE POWER STATION OFF-RAMP, INTO JAN SMUTS DRIVE, LEFT INTO ELAND STREET, RIGHT INTO PROTEA STREET, LEFT INTO DR ABDURAGHMAN AVE, RIGHT INTO CROSS STREET, LEFT INTO SPRINGBOK STREET, LEFT INTO HICKORY STREET, RIGHT INTO DR ABDURAGHMAN AVE, INTO CORNFLOWER STREET, INTO BLOSSOM STREET, TNTO KLIFONTEIN STREET TO BRIDGETOWN AND RETURN AS FOLLOWS: LEFT INTO KLIPFONTEI , LEFT INTO VANGUARD DRIVE, LEFT ONTO N2, INTO DE WALL DRIVE, INTO EASTERN BOULEVARD, LEFT INTO OSWALD PIROW STREET, RIGHT INTO TOP DECK CAPE TOWN RAILWAY STATION CAPE TOWN SUBJECT TO THE CONDITION THAT NO PASSENGERS ARE PICKED UP WITHIN A RADIUS OF 400M AT ANY TAXI RANK IN BRIDGETOWN. 13 RIGHT INTO DR ABDURAHMAN AVENUE, INTO CORNFLOWER STREET, INTO BLOSSOM STREET, INTO KLIPFONTEIN STREET TO BRIDGETOWN AND RETURN AS FOLLOWS: LEFT INTO KLIPFONTEIN ROAD, LEFT INTO VANGUARD DRIVE, LEFT ONTO N2, INTO DE WALL DRIVE, INTO EASTERN CAPE BOULEVARD, LEFT INTO OSWALD PIROW STREET, RIGHT TNTO TOP DECK CAPE TOWN RAILWAY STATION CAPE TOWN SUBJECT TO THE FOLLOWING CONDITION THAT NO PASSENGERS ARE PICKED UP AT ANY RANK IN BRIDGETOWN.NO

PICKING UP OF PASSENGERS WITHIN A 400 METRES RADUIS FROM ANY TAXI RANK ΙN BRIDGETOWN. K62 CAPE TOWN - GARDENS _____ FROM TAXI RANK AT LOWER PLEIN STREET, CAPE TOWN, RIGHT INTO DARLING STREET, LEFT INTO ADDERLEY STREET OR CONTINUE UP PLEIN STREET, TURN RIGHT INTO BUREAU STREET, LEFT INTO ADDERLEY STREET, RIGHT INTO WALE STREET, LEFT INTO LONG STREET, KEW STREET GARDENS, LEFT AND RETURN AS FOLLOWS: RIGHT STREET WHICH BECOMES FIR DALE STREET, RIGHT INTO RIEBEECK STREET, INTO ADDERLEY INTO CONSTANTIA STREET, LEFT INTO STRAND STREET AND RIGHT INTO LOWER PLEIN STREET, CAPE TOWN - ORANJEZICHT _____ FROM LOWER PLEIN STREET TAXI RANK, CAPE TOWN, INTO DARLING STREET, LEFT INTO ADDERLEY STREET, LEFT INTO BUREAU STREET, RIGHT INTO PLEIN STREET WHICH BECOMES HATFIELD STREET, ALONG UPPER ONGE STREET, RIGHT INTO MONTROSE STREET, LEFT INTO MARMION STREET TO TERMINUS STREET IN ORANJEZICHT AND RETURN AS FOLLOWS: DOWN MARMION STREET, RIGHT INTO MOLTENO STREET, LEFT , LEFT INTO LOFF STREET, LEFT INTO BUITENSINGEL, RIGHT INTO LOOP STREET, RIGHT INTO RIEBEECK STREET, INTO ADDERLEY STREET, LEFT INTO STRAND STREET AND RIGHT INTO LOWER PLEIN STREET, CAPE TOWN. K64 CAPE TOWN - CABLEWAY STATION _____ DEPART FROM TAXI RANK AT LOWER PLEIN STREET, CAPE TOWN, TURN RIGHT INTO DARLING STREET, LEFT INTO ADDERLY STREET WHICH RUNS INTO WALE STREET, LEFT INTO BUITENGRACHT STREET, ALONG BUITENGRACHT STREET WHICH BECOMES NEW CHURCH STREET, CONTINUE ALONG NEW CHURCH STREET WHICH BECOMES KLOOF NEK, LEFT INTO TAFELBERG ROAD TO LOWER CABLE WAY AND RETURN OR DEPART FROM TAXI RANK AT LOWER PLEIN STREET, TURN RIGHT INTO BARBAU STREET, LEFT INTO ADDERLEY STREET WHICH BECOMES WALE STREET, LEFT INTO BUITENGRACHT STREET WHICH BECOMES NEW CHURCH STREET CONTINUE, ALONG NEW CHURCH STREET WHICH BECOMES KLOOF NEK, LEFT INTO TAFELBERG ROAD TO LOWER CABLE WAY AND RETURN DOWN TAFELBERG ROAD INTO KLOOF NEK ROAD WHICH BECOMES NEW CHURCH STREET WHICH BECOMES BUITENGRACHT STREET CONTINUE TILL WALE STREETINTERSECTION, TURN RIGHT INTO WALE STREET THEN LEFT INTO LOOF STREET TILL THE STRAND STREET INTERSECTION TURN RIGHT INTO STRAND STREET AND CONTINUE TILL LOWER PLEIN STREET TURN RIGHT AND STOP AT THE TAXI RANK. 17 WHICH BECOMES KLOOF NEK, LEFT INTO TAFELBERG ROAD TO LOWER CABLE WAY AND RETURN DOWN TAFELBERG ROAD INTO KLOOF NEK ROAD WHICH BECOMES NEW CHURCH STREET WHICH BECOMES BUITENGRACHT STREET, CONTINUE TILL WALE STREET INTERSECTION, TURN RIGHT INTO WALE STREET THEN LEFT INTO KLOOF STREET TILL THE STRAND INTERSECTION TURN RIGHT INTO STRAND STREET AND CONTINUE TILL LOWER PLEIN STREET TURN RIGHT AND STOP AT THE TAXI RANK.

OP.8236262. (2) BRENDA LOUISE MEYER ID NO 6107020152085. (3) DISTRICT: MOSSELBAAI. POSTAL ADDRESS: POSBUS 382, GROOTBRAKRIVIER, GROOTBRAKRIVIER,

6525. (4) NEW APPLICATION. (5) 1 X 5 PASSENGERS. (6) THE CONVEYANCE OF OTHER. (7) AUTHORITY: 933 GROOT BRAK RIVER - GEORGE _____ FROM GREEN HAVEN BUS STOP INTO AMY SEARLE ROAD GROOT BRAK RIVER RIGHT TNTO AMY SEARLE STREET LEFT INTO LANG STREET INTO CHARLES STREET RIGHT INTO STASIE ROAD LEFT INTO R102 LEFT INTO YORK STREET RIGHT INTO COURTNEY STREET TILL FRIENDLY GROCER PARKING AREA GEORGE AND RETURN ALONG THE SAME ROUTE. 932 GROOT BRAK RIVER - MOSSEL BAY FROM GREEN HAVEN BUS STOP INTO AMY SEARLE ROAD GROOT BRAK RIVER RIGHT INTO AMY SEARLE STREET RIGHT INTO LANG STREET INTO N2 ALONG THE N2 TURN RIGHT INTO TURN OFF TO MOSSEL BAY RIGHT INTO FOURIE ROAD RIGHT INTO KERK STREET LEFT INTO MONTAGUE STREET LEFT INTO ERNEST ROBINSON STREET INTO PARKING AREA TAXI RANK AT ERNEST ROBINSON STREET AND RETURN ALONG THE SAME ROUTE. OP.8236318. (2) DIEDERICKS ERUFAAN E ID NO 6901185076083. (3) DISTRICT: CAPE TOWN. POSTAL ADDRESS: 5 MIDDLE AVENUE, SCHAAPKRAAL, CAPE TOWN, 7941. (4) NEW APPLICATION. (5) 1 X 4 PASSENGERS. (6) THE CONVEYANCE OF OTHER. (7) AUTHORITY: METERED SEDAN TAXI PASSENGERS: WITH PICK UP POINTS WITHIN A RADIUS OF 10 KM FROM PLACE OF BUSINESS SITUATED AT 30 GREATMORE STREET, WOODSTOCK TO POINTS WITH A RADIUS OF 35KM AND RETURN. OP.8236577. (2) JULIES F.D. FD ID NO 5407185054089. POSTAL ADDRESS: B26 14 DE LAAN, DARLING, DARLING, 7345 OP.8236971. (2) MBOLOMPO ZOLA Z ID NO 6710055855082. (3) DISTRICT: WYNBERG. POSTAL ADDRESS: 482 NDLELA STREET, NEW CROSSROADS, NYANGA EAST, 7755. (4) NEW APPLICATION. (5) 1 X 14 PASSENGERS. (6) THE CONVEYANCE OF TAXI PASSENGERS. (7) AUTHORITY: E43 SAMORA MACHEL - CAPE TOWN _____ FROM SAMORA MACHEL, INTO CHRIS HANI CRESCENT, RIGHT INTO OLIVER THAMBO DRIVE, RIGHT INTO VANGUARD DRIVE, LEFT ONTO N2, ALONG N2 WHICH BECOMES SETTLERS WAY, WHICH BECOMES EASTERN BOULEVARD, LEFT INTO OSWALD PIROW STREET, RIGHT ONTO TOP DECK CAPE TOWN RAILWAY STATION CAPE TOWN AND RETURN ALONG THE SAME ROUTE SUBJECT TO THE CONDITION THAT ON THE FORWARD JOURNEY NO PASSENGERS ARE PICKED -UP AFTER LEAVING SAMORA MACHEL AND ON THE RETURN JOURNEY NO PASSENGERS ARE DROPPED -OFF BEFORE REACHING SAMORA MACHEL. OP.8237077. (2) MXI ZILINDILE GIDEON ZG ID NO 5804095836086. (3) DISTRICT: WYNBERG. POSTAL ADDRESS: NY 100-58, GUGULETHU, 7750. (4) NEW APPLICATION. (5) 1 X 10 PASSENGERS. (6) THE CONVEYANCE OF OTHER. (7) AUTHORITY: SCHOLAR TRANSPORT _____ FROM KHAYELITSHA, TO GUGULETHU PROCEED TO NY1-TO KEWTOWN, SILVERLEA, RYLANDS, NED DOMAN SCHOOLS AND RETURN. TIME TABLE _____

AFTERNOON -15H00 OP.8237199. (2) DRIVE DIRECT CAR RENTAL CW ID NO 200611152223. (3) DISTRICT: GANYESA. POSTAL ADDRESS: POSTNET SUITE#74, PRIVATE BAG X 21, HOWARD PLACE, 7450. (4) NEW APPLICATION. (5) 1 X 5 PASSENGERS. (6) THE CONVEYANCE OF OTHER. (7) AUTHORITY: TOURIST SERVICE _____ FROM PICK UP POINTS WITHIN A RADIUS OF 30KM FROM PLACE OF BUSINESS SITUATED AT 23 PACKER AVENUE EPPING INDUSTRIA 2 TO POINTS WITHIN THE WESTERN CAPE AND RETURN. OP.8237200. (2) DRIVE DIRECT CAR RENTAL CW ID NO 200611152223. (3) DISTRICT: GANYESA. POSTAL ADDRESS: POSTNET SUITE#74, PRIVATE BAG X 21, HOWARD PLACE, 7450. (4) NEW APPLICATION(LATE RENEWAL). (5) 1 X 5 PASSENGERS. (6) THE CONVEYANCE OF OTHER. (7) AUTHORITY: TOURIST SERVICE _____ FROM PICK UP POINTS WITHIN A RADIUS OF 30KM FROM PLACE OF BUSINESS SITUATED AT 23 PACKER AVENUE EPPING INDUSTRIA 2 TO POINTS WITHIN THE WESTERN CAPE AND RETURN. OP.8237201. (2) DRIVE DIRECT CAR RENTAL CW ID NO 200611152223. (3) DISTRICT: GANYESA. POSTAL ADDRESS: POSTNET SUITE#74, PRIVATE BAG X 21, HOWARD PLACE, 7450. (4) NEW APPLICATION(LATE RENEWAL). (5) 1 X 4 PASSENGERS. (6) THE CONVEYANCE OF OTHER. (7) AUTHORITY: TOURIST SERVICE FROM PICK UP POINTS WITHIN A RADIUS OF 30KM FROM PLACE OF BUSINESS SITUATED AT 23 PACKER AVENUE EPPING INDUSTRIA 2 TO POINTS WITHIN THE WESTERN CAPE AND RETURN. OP.8237256. (2) CHOONOO ANWAR A ID NO 6407085118082. (3) DISTRICT: WYNBERG. POSTAL ADDRESS: 37 CHURCH STREET, ATHLONE, ATHLONE, 7764. (4) NEW APPLICATION. (5) 1 X 4 PASSENGERS. (6) THE CONVEYANCE OF OTHER. (7) AUTHORITY: METERED TAXI SERVICE ------CONVEYANCE OF METERED TAXI PASSENGERS WITH PICK UP POINTS WITHIN A RADUIS OF 15KM FROM PLACE OF BUSINESS TO POINTS WITHIN 35KM AND RETURN. TARIFF: _____ START (FLAG FALL)R2,00 FOR EACH KILOMETER.....R10,00 WAITING TIME: FOR EVERY HOUR WAITING TIME......R48,00 (ONLY TO BE CHARGED WHEN THE HIRER REQUEST THE TAXI TO WAIT) LUGGAGE: FOR THE FIRST 25 KILOGRAMS.....NO CHARGE EVERY EXTRA 25 KILOGRAMS OR PART THEREOF.....R1,00 OP.8237260. (2) WYNAND JURIE HENDRIKS JH ID NO 5511025074080. (3) DISTRICT: CLANWILLIAM. POSTAL ADDRESS: MIDDELSTRAAT 6, WUPPERTHAL, 8138. (4) NEW APPLICATION. (5) 1 X 15 PASSENGERS. (6) THE CONVEYANCE OF TAXI PASSENGERS. (7) AUTHORITY:

WUPPERTHAL-CLANWILLIAM

MORNING-08H00

WUPPERTHAL TAXI RANK, PARKHUISPAS, R364, LINKS IN HOOFSTRAAT, CLANWILLIAM TAXI RANK EN TERUG OP DIESELFDE ROETE. CHARTER SERVICE FROM WUPPERTHAL TO DESTINATIONS IN RSA WITHIN A RADIUS OF 600 KM AND BACK ON THE SAME ROUTE. OP.8237321. (2) GOVENDER JOHNSON J ID NO 8411235263085. (3) DISTRICT: WYNBERG. POSTAL ADDRESS: V523 CIKO STREET, SITE B, KHAYELITSHA, 7785. (4) NEW APPLICATION. (5) 1 X 14 PASSENGERS. (6) THE CONVEYANCE OF OTHER. (7) AUTHORITY: CHARTER SERVICE _____ FROM THE PICK UP POINT WITHIN THE RADIUS OF 40KM FROM PLACE OF BUSINESS SITUATED AT V523 CIKO STREET, KHAYELITSHA TO POINTS WITHIN THE RSA AND RETURN. OP.8237322. (2) PONIE KHALAZILE WELCOME KW ID NO 6502165321083. (3) DISTRICT: WYNBERG. POSTAL ADDRESS: 473 ZONE 19, LANGA, 7455. (4) NEW APPLICATION. (5) 1 X 14 PASSENGERS. (6) THE CONVEYANCE OF OTHER. (7) AUTHORITY: CHARTER SERVICE _____ FROM THE PIEK UP POINT WITH THE RADUIS OF 50 KM FROM THE PLACE OF BUSINESS WHICH IS SITUATED AT NO 473 ZONE 19 LANGA TO POINTS WITH THE REPUBLIC OF SOUTH AFRICA AND RETURN. OP.8237331. (2) PETER SM ID NO 7203025809081. (3) DISTRICT: WYNBERG. POSTAL ADDRESS: PHEZUKOMKHONO STREET, LOWER CROSS ROADS, CAPE TOWN, 7750. (4) NEW APPLICATION. (5) 1 X 14 PASSENGERS. (6) THE CONVEYANCE OF OTHER. (7) AUTHORITY: CHARTER SERVICE _____ FROM THE PICK UP POINT WITHIN THE RADIUS OF 40 KM, FROM THE PLACE OF BUSINESS SITUATED AT 7643 PHEZUKOMKHONO STREET LOWER CROSSROADS TO PLACES WITHIN THE RSA AND RETURN. OP.8237344. (2) MERINO VG ID NO 6206295177080. (3) DISTRICT: EERSTE RIVER. POSTAL ADDRESS: 19 CAMELLIA STREET, FOREST VILLAGE, EERSTERIVER, 7100. (4) NEW APPLICATION. (5) 1 X 16 PASSENGERS. (6) THE CONVEYANCE OF OTHER. (7) AUTHORITY: CHARTER SERVICE FROM PLACE OF BUSINESS 19 CAMELLIA STREET, FOREST VILLAGE EERSTE RIVIER WITHIN A PICK UP RADUIS OF 100 KM TO POINTS WITIN RSA AND RETURN. OP.8237394. (2) ISAACS ERROL WINSON EW ID NO 4907245101086. (3) DISTRICT: MALMESBURY. POSTAL ADDRESS: 1 TOLL STREET, MAMRE, 7347. (4) NEW APPLICATION. (5) 1 X 14 PASSENGERS. (6) THE CONVEYANCE OF OTHER. (7) AUTHORITY: SCHOLAR SERVICE _ _ _ _ _ _ _ _ _ _ _ _ _ _ _ _ _ _ CONVEYANCE OF LEARNERS OF DARLING PRIMARY SCHOOL FROM THEIR RESIDENCE TO THE PREMISES OF THE SCHOOL AND RETURN. TIMETABLE MORNING 06H45

AFTERNOON 14H00

OP.8237416. (2) GAMAT ZAIN PETERSEN ZP ID NO 4302275094080. (3) DISTRICT: BELLVILLE. POSTAL ADDRESS: 25 MARKET STREET, PAROW VALLEY, 7500. (4) NEW APPLICATION. (5) 1 X 10 PASSENGERS. (6) THE CONVEYANCE OF OTHER. (7) AUTHORITY: CHARTER SERVICE -----LIMITED TO CONVEANCE OF PIXIEXALAND DAYCARE PAROW VALLEY TO PAROW VALLEY PREP SCHOOL AND RETURN. TIME TABLE: MORNINGS 07H30 08H00 AFTERNOON 13H00 14H00 OP.8237440. (2) VANGA BONISILE WISEMAN BW ID NO 6006156015084. (3) DISTRICT: WYNBERG. POSTAL ADDRESS: C82 B, SITE C, KHAYELITSHA, 7784. (4) NEW APPLICATION. (5) 1 X 14 PASSENGERS. (6) THE CONVEYANCE OF OTHER. (7) AUTHORITY: CHARTER SERVICE _____ FROM PICK UP POINTS WITHIN THE RADIUS OF 50 KM FROM PLACE OF BUSINESS WHICH IS SITUATED AT NO B590A KWANGLE STREET, KHAYELITSHA TO POINTS WITHIN THE RSA AND RETURN. OP.8237446. (2) LIPARI MARSHA SANDRA ID NO 7207290184088. (3) DISTRICT: WYNBERG. POSTAL ADDRESS: 143 PERTH ROAD, ZEEKOEVLEI, 7941. (4) NEW APPLICATION. (5) 1 X 10 PASSENGERS. (6) THE CONVEYANCE OF OTHER. (7) AUTHORITY: CHARTER SERVICE _____ FROM PLACE OF RESIENCE WITH THE RADIUS OF 45 KM IN THE RSA SCHOLAR SERVICE _____ LEANERS FROM PLUMSTEAD PRETORY SCHOOL, JOHN GRAHM PRIMARY SCHOL FROM THEIR PLACE OF RESIDENCE TO THE PREMISES OF THE SCHOOLS AND RETURN. TIME TABLE _____ PICK UP: 06H45 - 08H00 AM DROP OFF: 13H00 - 15H30 PM OP.8237447. (2) LIPARI MARSHA SANDRA ID NO 7207290184088. (3) DISTRICT: WYNBERG. POSTAL ADDRESS: 143 PERTH ROAD, ZEEKOEVLEI, 7941. (4) NEW APPLICATION. (5) 1 X 10 PASSENGERS. (6) THE CONVEYANCE OF OTHER. (7) AUTHORITY: CHARTER SERVICE _____ FROM PLACE OF BUSINESS SITUATED AT 143 PERTH ROAD, ZEEKOEVLEI WITH A RADTUS OF 45 KM TO POINTS WITHIN THE RSA AND RETURN. SCHOLAR SERVICE _____ LEARNERS FROM PLUMSTEAD PREPARATORY SCHOOL, JOHN GRAHAM PRIMARY SCHOOL

FROM

THEIR PALCES OF RESIDENCE TO THE PREMISES OF THE SCHOOLS AND RETURN. TIMETABLE MORNING 06H45 - 08H00 AFTERNOON 13H30 - 15H30 OP.8237677. (2) RAYAANA REDDY R ID NO 8303090245085. (3) DISTRICT: RADIUS. POSTAL ADDRESS: 5 EREPERIWAY, STRANDFONTEIN, STRANDFONTEIN, 7798. (4) NEW APPLICATION. (5) 1 X 14 PASSENGERS. (6) THE CONVEYANCE OF OTHER. (7) AUTHORITY: CHARTER SERVICE _____ FROM THE PICK UP POINTS SITUATED WITHIN A RADUIS OF 35 KM FROM THE PLACE OF BUSINESS SITUATED AT 15 ERE PEP WAY STRANDFONTEIN AND RETURN. OP.8237951. (2) DEAL WITH OUR GUYS ID NO 200502388823. (3) DISTRICT: CAPE TOWN. POSTAL ADDRESS: 19 BOTHA STREET, PAARL, PAARL, 7646. (4) NEW APPLICATION. (5) 1 X 14 PASSENGERS. (6) THE CONVEYANCE OF OTHER. (7) AUTHORITY: CHARTER SERVICES _____ WITH PICK UP POINTS WITHIN A RADIUS OF 50KM FROM PLACE OF BUSINESS 19 BOTHA STREET PAARL TO POINTS WITHIN THE WESTERN CAPE AND RETURN. OP.8238392. (2) MOGAMAT FORTUNE M ID NO 5903165228081. (3) DISTRICT: CAPE TOWN. POSTAL ADDRESS: YUSUF DRIVE, CAPE TOWN, CAPE TOWN, 8000. (4) NEW APPLICATION. (5) 1 X 5 PASSENGERS. (6) THE CONVEYANCE OF OTHER. (7) AUTHORITY: METERED TAXI SERVICE WITHIN A RADIUS OF 2KM FROM YUSUF DRIVE, BO KAAP TO POINTS WITHIN A RADIUS OF 50KM AND RETURN. TARRIF: PER KM.....R10.00 WAITING TIME.....R48.00 OP.8238404. (2) HANNASBAAI FISHING CO (PTY) LTD ID NO 9400755070028. (3) DISTRICT: VREDENBURG. POSTAL ADDRESS: POSBUS 78, ST HELENABAAI, 7390. (4) NEW APPLICATION. (5) 1 X 16 PASSENGERS. (6) THE CONVEYANCE OF OTHER. (7) AUTHORITY: CONVEYANCE OF EMPLOYEES _____ OWN STAFF OF HANNASBAAI FISHING CO(PTY)LTD FROM THEIR PLACES OF RESIDENCE AT VREDENBURG, ST HELENABAY AND SALDANHA TO THE PREMISES OF HANNASBAAI FISHING CO(PTY)LTD SITUATED AT ST HELENABAY AND VREDENBURG AND RETURN. TIMETABLE _____ PICK UP DROP OFF 06:30 08:30 17:00 18:30 OP.8238408. (2) CUPIDO N N ID NO 5707095073081. (3) DISTRICT: VREDENBURG. POSTAL ADDRESS: 13 HERVILLE STR, DIAZVILLE, SLADANHA, 7395. (4) NEW APPLICATION. (5) 1 X 5 PASSENGERS. (6) THE CONVEYANCE OF OTHER. (7) AUTHORITY:

METERED TAXI SERVICE

_____ FROM POINTS WITHIN A RADIUS OF 15KM FROM 13 HERLILLE STREET, DIAZVILLE SALDANHA TO POINTS WITHIN A RADIUS OF 60KM OF SALDANHA VREDENBURG JURISDICTION. CHARTER SERVICE _____ FROM PICK UP POINTS WITHIN A RADIUS OF 35KM TO POINTS WITHIN THE RSA AND RETURN. OP.8238410. (2) GLENDALE SECONDARY SCHOOL ID NO 1001259XY0008. (3) DISTRICT: WYNBERG. POSTAL ADDRESS: CARAVELLE AND WELTEVREDEN, ROCKLANDS, MITCHELLS PLAIN, 7798. (4) NEW APPLICATION. (5) 1 X 22 PASSENGERS. (6) THE CONVEYANCE OF OTHER. (7) AUTHORITY: SCHOLAR TRANSPORT _____ LEARNERS, EDUCATORS AND PARENTS OF LEARNERS OF GLENDALE SECONDARY SCHOOL TO SPORTING OUTINGS, EXCURSIONS AND EDUCATIONAL TOURS AND TO OTHER SPECIAL EVENTS TO POINTS WITHIN THE RSA AND RETURN. OP.8238411. (2) PAARL SCHOOL OF SKILLS ID NO 1145011040004. (3) DISTRICT: PAARL. POSTAL ADDRESS: PRIVATE BAG X6004, SOUTHERN PAARL, 7624. (4) NEW APPLICATION. (5) 1 X 50 PASSENGERS. (6) THE CONVEYANCE OF OTHER. (7) AUTHORITY: CONVEYANCE OF OWN LEARNERS _____ DEPART PAARL SCHOOL OF SKILLS IN THE MORNING AT 05H30 VIA FRANSCHHOEK, WELLINGTON, STELLENBOSCH, KLAPMUTS, AGTER PAARL, PAARL AND ARRIVE AT 07H50. DEPART AT SCHOOL IN THE AFTERNOON AT 14H00 VIA ALL MENTIONED PLACES ABOVE AND BACK TO SCHOOL AT 16H30. CHARTER SERVICE _____ FROM PICK UP POINTS WITHIN A RADIUS OF 8KM WITHIN THE ADMIMISTRATIVE AREA OF PAARL TO PLACES SITUATED WITHIN THE RSA AND RETURN. OP.8238418. (2) NDIKANDIKA LE ID NO 7510165731085. (3) DISTRICT: CAPE TOWN. POSTAL ADDRESS: 31344 INUWE STREET, PHASE 3, DUNOON, 7441. (4) NEW APPLICATION. (5) 1 X 15 PASSENGERS. (6) THE CONVEYANCE OF OTHER. (7) AUTHORITY: CHARTER SERVICE _____ PICK UP POINTS WITHIN A RADIUS OF 35 KM FROM PLACE OF BUSINESS SITUATED ΑТ 31344 INUWE STREET PHASE 3 DUNOON TO POINTS WITHIN THE RSA AND RETURN. OP.8238607. (2) DAMBILE KULA ID NO 7606036493085. (3) DISTRICT: KNYSNA. POSTAL ADDRESS: 1140 LANG STRAAT, KRANSHOEK, PLETTENBERG BAY, 6600. (4) NEW APPLICATION. (5) 1 X 15 PASSENGERS. (6) THE CONVEYANCE OF TAXI PASSENGERS. (7) AUTHORITY: 901 KRANSHOEK - PLETTENBERG BAY _____ FROM TAXI RANK AT VOORTREKKER ROAD KRANSHOEK RIGHT INTO ROBBERG ROAD RIGHT INTO PIESANGVALLEI ROAD LEFT INTO STRAND STREET INTER LINK TO MARINE DRIVE RIGHT INTO HOOG STREET TILL TAXI RANK AT PLETTENEBRG BAY AND RETURN ALONG THE SAME ROUTE.

OP.8238614. (2) NGONO XOLANI X ID NO 6204155972088. (3) DISTRICT: KNYSNA. POSTAL ADDRESS: P O BOX 1043, QOLWENI LOCATION, PLETTENBERG BAY, 6600. (4) NEW APPLICATION. (5) 1 X 15 PASSENGERS. (6) THE CONVEYANCE OF TAXI PASSENGERS. (7) AUTHORITY: 826 PLETTENBERG BAY - KNYSNA

FROM TAXI RANK AT PLETTENBERG BAY INTO HOOG STREET RIGHT INTO MARINE ROAD LEFT INTO N2 LINK TO MAIN STREET KNYSNA LEFT INTO GREY STREET LEFT INTO NELSON STREET TO TAXI RANK AT KNYSNA AND RETURN ALONG THE SAME ROUTE. BOSSIESGIF-PLETTENBERGBAAI

VANAF BOSSIESGIF IN THERON STRAAT REGS IN HUTCHINSON STRAAT LINKS IN FARRIS STRAAT LINKS IN TRUTER STRAAT OOR N2 IN MARINE DRIVE LINKS IN HOOG STRAAT TOT BY TAXI RANK PLETTENBERGBAAI EN TERUG.

OP.8238617. (2) NGOGELA MZWABANTU M ID NO 7705275307087. (3) DISTRICT: KNYSNA. POSTAL ADDRESS: P O BOX 1446, PLETTENBERG BAY, PLETTENBERG BAY, 6600. (4) NEW APPLICATION. (5) 1 X 15 PASSENGERS. (6) THE CONVEYANCE OF TAXI PASSENGERS. (7) AUTHORITY: 826 PLETTENBERG BAY - KNYSNA

FROM TAXI RANK AT PLETTENBERG BAY INTO HOOG STREET RIGHT INTO MARINE ROAD LEFT INTO N2 LINK TO MAIN STREET KNYSNA LEFT INTO GREY STREET LEFT INTO NELSON STREET TO TAXI RANK AT KNYSNA AND RETURN ALONG THE SAME ROUTE.

OP.8238630. (2) THEMBIKHAYA NIKISI ID NO 7812225534081. (3) DISTRICT: KNYSNA. POSTAL ADDRESS: PO BOX 656, HARKERVILLE, PLETTENBERG BAY, 6600. (4) NEW APPLICATION. (5) 1 X 15 PASSENGERS. (6) THE CONVEYANCE OF TAXI PASSENGERS. (7) AUTHORITY: 826 PLETTENBERG BAY - KNYSNA

FROM TAXI RANK AT PLETTENBERG BAY INTO HOOG STREET RIGHT INTO MARINE ROAD LEFT INTO N2 LINK TO MAIN STREET KNYSNA LEFT INTO GREY STREET LEFT INTO NELSON STREET TO TAXI RANK AT KNYSNA AND RETURN ALONG THE SAME ROUTE. BOSSIESGIF-PLETTENBERGBAAI

VANAF BOSSIESGIF IN THERON STRAAT REGS IN HUTCHINSON STRAAT LINKS IN FARRIS STRAAT LINKS IN TRUTER STRAAT OOR N2 IN MARINE DRIVE LINKS IN HOOG STRAAT TOT BY TAXI RANK PLETTENBERGBAAI EN TERUG.

OP.8238650. (2) NOCEZO MELIKHAYA ELVIS ME ID NO 7702225694086. (3) DISTRICT: KNYSNA. POSTAL ADDRESS: 35 ANGOLA STREET, KWANOKUTHULA, PLETTENBERG BAY, 6600. (4) NEW APPLICATION. (5) 1 X 9 PASSENGERS. (6) THE CONVEYANCE OF TAXI PASSENGERS. (7) AUTHORITY: 826 PLETTENBERG BAY - KNYSNA

FROM TAXI RANK AT PLETTENBERG BAY INTO HOOG STREET RIGHT INTO MARINE ROAD LEFT INTO N2 LINK TO MAIN STREET KNYSNA LEFT INTO GREY STREET LEFT INTO NELSON STREET TO TAXI RANK AT KNYSNA AND RETURN ALONG THE SAME ROUTE. 777 KWANONKUTHULA - PLETTENBERG BAY

FROM TAXI RANK AT CORNER OF SKOSANA AND SISHUBU STREETS KWANONKUTHULA, INTO SISHUBA STREET, RIGHT INTO N2, ALONG N2, RIGHT INTO MARINE DRIVE, LEFT INTO SEAWITCH AVE TO THE TAXI RANK IN PLETTENBERG BAY AND RETURN ALONG THE

SAME ROUTE. OP.8238877. (2) GUBANGXA PN ID NO 6206290672085. (3) DISTRICT: WYNBERG. POSTAL ADDRESS: 26 DE VILLIERS ROAD, KOMMETJIE, FISH HOEK, 7975. (4) NEW APPLICATION. (5) 1 X 4 PASSENGERS. (6) THE CONVEYANCE OF OTHER. (7) AUTHORITY: METERED TAXI PASSENGERS _____ FROM PLACE OF BUSINESS SITUATED AT 19 934 MANDELS PARK, VICTORIA MXENGE CRESCENT, KHAYELITSHA WITHIN A RADIUS OF 35 KILOMETERS TO POINTS SITUATED WITHIN A RADIUS OF 100 KILOMETERS AND RETURN. TARIFF: START (FLAG FALL)R2.00 FOR EACH KILOMETER.....R10.00 WAITING TIME: FOR EVERY HOUR WAITING TIME......R48.00 (ONLY TO BE CHARGED WHEN THE HIRER REQUEST THE TAXI TO WAIT) LUGGAGE: FOR THE FIRST 25 KILOGRAMS.....NO CHARGE OP.8238969. (2) MTETO NOLUBABALO N ID NO 7906010614080. (3) DISTRICT: WYNBERG. POSTAL ADDRESS: ZONE 9 NO 72, LANGA, 7455. (4) NEW APPLICATION. (5) 1 X 14 PASSENGERS. (6) THE CONVEYANCE OF TAXI PASSENGERS. (7) AUTHORITY: CHARTER SERVICE _____ FROM THE PICK UP POINT WITHIN THE RADIUS OF 50KM FROM PLACE OF BUSINESS SITUATED AT NO 72 ZONE 9 LANGA TO POINTS WITHIN THE REPUBLIC OF SOUTH AFRICA AND RETURN. OP.8239376. (2) MATU ZUKILE Z ID NO 8105255724089. (3) DISTRICT: WYNBERG. POSTAL ADDRESS: 4388 STULO STREET, OLD CROSSROAD, NYANGA, 7750. (4) NEW APPLICATION. (5) 1 X 7 PASSENGERS. (6) THE CONVEYANCE OF OTHER. (7) AUTHORITY: CHARTER SERVICE PICK UP POINT FROM NYANGA TO POINTS WITHIN THE RSA AND RETURN. OP.8239475. (2) PHEZISA B W B ID NO 6812257024085. (3) DISTRICT: CALEDON. POSTAL ADDRESS: PO.BOX 291, GRABOUW, GRABOUW, 7160. (4) NEW APPLICATION. (5) 1 X 14 PASSENGERS. (6) THE CONVEYANCE OF OTHER. (7) AUTHORITY: CHARTER SERVICE _____ FROM PICK UP POINTS WITHIN A RADIUS OF 30KM FROM PLACE OF BUSINESS AT 60.58 ROOIDAK, GRABOUW TO POINTS WITHIN THE RSA AND RETURN. OP.8239696. (2) JALI BANELE RAYMOND BR ID NO 6902275624089. (3) DISTRICT: KNYSNA. POSTAL ADDRESS: P.O. BOX 2653, KNYSNA, 6570. (4) NEW APPLICATION. (5) 1 X 15 PASSENGERS. (6) THE CONVEYANCE OF TAXI PASSENGERS. (7) AUTHORITY: 996 KNYSNA - HORNLEE _____ FROM TAXI RANK AT NELSON STREET KNYSNA RIGHT INTO GEORGE STREET LEFT INTO MARKET STREET RIGHT INTO MAIN STREET TO INTERSECTION WITH N2 RIGHT WITH

TURN OFF TO HORNLEE LEFT INTO SUNRIDGE STREET LEFT INTO DAVIDSON STREET

HORNLEE AND RETURN ALONG THE SAME ROUTE

997 KNYSNA - NEKKIES

FROM TAXI RANK AT NELSON STREET KNYSNA RIGHT INTO GEORGE STREET LEFT INTO MARKET STREET RIGHT INTO MAIN STREET TO INTERSECTION WITH N2 ALONG THE N2 LEFT WITH TURN OFF TO NEKKIES LEFT INTO UNION ROAD TILL DROP OFF POINT INTO NEKKIES AND RETURN ALONG THE SAME ROUTE. 998 KNYSNA - CONCORDIA (KNYSNA) _____ FROM TAXI RANK AT NELSON STREET KNYSNA RIGHT INTO GEORGE STREET RIGHT INTO GREY STREET STRAIGHT PASS WHITE INFORMAL SETTLEMENT TO CONCARDIA (KNYSNA) AND RETURN ALONG THE SAME ROUTE. 999 KNYSNA - KEURHOEK _____ FROM TAXI RANK AT NELSON STREET KNYSNA RIGHT INTO GEORGE STREET RIGHT TNTO GREY STREET LEFT INTO INTERSECTION WITH N2 ALONG N2 FOR 8KM TILL TURN OFF TO KEURHOEK SUBURB AND RETURN ALONG THE SAME ROUTE. OP.8240258. (2) MAKHADI MZWABANTU MICHAEL MM ID NO 6810145955080. (3) DISTRICT: WYNBERG. POSTAL ADDRESS: 12259, DELFT SOUTH, DELFT, 7100. (4) NEW APPLICATION. (5) 1 X 14 PASSENGERS. (6) THE CONVEYANCE OF OTHER. (7) AUTHORITY: CHARTER _____ FROM THE PICK IP POINTS WITHIN THE RADIUS OF 40KM FROM THE PLACE OF BUSINESS WHICH IS SITUATED AT NO 3 ZONE 4 LANGA TO POINTS WITHIN THE RSA AND RETURN. OP.8240259. (2) JOJA BHOTSOTSO NKOSINATHI B.N ID NO 8008135525082. (3) DISTRICT: WYNBERG. POSTAL ADDRESS: NO 43 MAMA WAY, SETTLERS WAY, LANGA, 7455. (4) NEW APPLICATION. (5) 1 X 14 PASSENGERS. (6) THE CONVEYANCE OF OTHER. (7) AUTHORITY: CHARTER _____ FROM THE PICK UP POINT WITHIN THE RADIUS OF 40KM FROM THE PLACE OF BUSINESS SITUATED AT NO 44 MAMA WAY SETTLERS WAY LANGA TO POINT WITHIN THE RSA AND RETURN. OP.8240466. (2) AAN DIE VOET VD SWARTBERG BK ID NO 984450223. (3) DISTRICT: NAMAKWALAND. POSTAL ADDRESS: 7 MEYERSTRAAT, OUDTSHOORN, OUDTSHOORN, 6620. (4) NEW APPLICATION. (5) 1 X 22 PASSENGERS. (6) THE CONVEYANCE OF OTHER. (7) AUTHORITY: GRANTED TOURIST SERVICE FROM PICK POINTS IN OUDTSHOON TO POINTS WITH THE REPUBLIC OF SOUTH AFRICA AND RETURN. OP.8240598. (2) MATHA SAMUEL S ID NO 5805195346082. (3) DISTRICT: KNYSNA. POSTAL ADDRESS: P.O. BOX 3699, 184 NEKKIES, KNYSNA, 6570. (4) NEW APPLICATION. (5) 1 X 15 PASSENGERS. (6) THE CONVEYANCE OF TAXI PASSENGERS. (7) AUTHORITY: KNYSNA-HORNLEE _____ 996 FROM TAXI RANK AT NELSON STREET KNYSNA RIGHT INTO GEORGE STREET LEFT INTO MARKET STREET RIGHT INTO MAIN STREET TO INTERSECTION WITH N2 RIGHT WITH

TURN OFF TO HORNLEE LEFT INTO SUNRIDGE STREET LEFT INTO DAVIDSON STREET

HORNLEE AND RETURN ALONG THE SAME ROUTE. KNYSNA-NEKKIES _____ 997 FROM TAXI RANK AT NELSON STREET KNYSNA RIGHT INTO GEORGE STREET LEFT INTO MARKET STREET RIGHT INTO MAIN STREET TO INTERSECTION WITH N2 ALONG THE N2 LEFT WITH TURN OFF TO NEKKIES LEFT INTO UNION ROAD TILL DROP OFF POINT INTO NEKKIES AND RETURN ALONG THE SAME ROUTE. KNYSNA-CONCORDIA (KNYSNA) _____ 998 FROM TAXI RANK AT NELSON STREET KNYSNA RIGHT INTO GEORGE STREET RIGHT TNTO GREY STREET STRAIGHT PASS WHITE INFORMAL SETTLEMENT TO CONCARDIA (KNYSNA) AND RETURN ALONG THE SAME ROUTE. KNYSNA-KEURHOEK _____ 999 FROM TAXI RANK AT NELSON STREET KNYSNA RIGHT INTO GEORGE STREET RIGHT INTO GREY STREET LEFT INTO INTERSECTION WITH N2 ALONG N2 FOR 8KM TILL TURN OFF TO KEURHOEK SUBURB AND RETURN ALONG THE SAME ROUTE. OP.8240826. (2) MAJIKELA NOMAWETHU EDITH N.E ID NO 6701130323089. (3) DISTRICT: CAPE TOWN. POSTAL ADDRESS: 14 BAKERS CRES, SUMMER GREENS, 7441. (4) NEW APPLICATION. (5) 1 X 14 PASSENGERS. (6) THE CONVEYANCE OF OTHER. (7) AUTHORITY: CHARTER SERVICE: FROM THE PICK UP POINT WITHIN THE RADIUS OF 40KM FROM THE PLACE OF BUSINESS WHICH IS SITUATED AT NO 14 BAKERS CRESCENT SUMMER GREENS, TO POINTS WITHIN THE RPUBLIC OF SOUTH AFRICA AND RETURN. OP.8242413. (2) WILLIAMS WINNIE W ID NO 5812060903088. (3) DISTRICT: KUILSRIVIER. POSTAL ADDRESS: PO BOX 3004, VOORBRUG, DELFT, 7100. (4) NEW APPLICATION. (5) 1 X 16 PASSENGERS. (6) THE CONVEYANCE OF TAXI PASSENGERS. (7) AUTHORITY: L18 LEIDEN/DELFT - BELLVILLE _____ FROM THE TAXI-RANK IN LEIDEN-C/O LEIDEN AVE & BARKA STREET VIA LEIDEN AVE, LEFT INTO DELFT MAIN ROAD, LEFT AT STELLENBOSCH ARTERIAL ROAD, RIGHT INTO SYMPHONY WAY, VIA MODDERDAM ROAD, LEFT AT BELRAIL ROAD, LEFT INTO TRAFFIC CIRCLE INTO TAXI INTERCHANGE BELLVILLE AND BACK VIA THE SAME ROUTE IN THE OPPOSITE DIRECTION. OP.8242957. (2) GEBU TEMBEKA BEAUTY TB ID NO 4703020528084. (3) DISTRICT: WYNBERG. POSTAL ADDRESS: 2303 NOMAWENI STREET, PHILLIPI, 7785. (4) ADDITIONAL AUTHORITY, PERMIT NO. 1761423/1 FROM GEBU TEMBEKA BEAUTY TB (15 X PASSENGERS, DISTRICT: WYNBERG). (5) 1 X 15 PASSENGERS. (6) THE CONVEYANCE OF TAXI PASSENGERS. (7) AUTHORITY: Permit No. 1761423/1 14 NYANGA - KILLARNEY _____ FROM TAXI RANK AT NYANGA, RIGHT INTO EMMS DRIVE, RIGHT INTO SITHANDATU STREET, LEFT INTO NTLANGANO STREET, INTO BORCHARDS QUARRY ROAD, LEFT ONTO N2, RIGHT INTO VANQUARD DRIVE, LEFT AT OFF-RAMP TO BOSMANSDAM ROAD, PROCEED ALONG BOSMANSDAM ROAD, RIGHT INTO MONTAGU DRIVE, RIGHT AT KOEBERG ROAD, LEFT INTO BLAAUWBERG ROAD, RIGHT INTO MARINE DRIVE TO BLUE PETER HOTEL BLAAUWBERG, PROCEED ALONG MARINE DRIVE TO MELKBOSSTRAND, PROCEED OVER THE R27, WEST COAST ROAD TO N7, RIGHT INTO N7, ALONG N7 TO POTSDAM ROAD, RIGHT INTO POTSDAM ROAD, ALONG POTSDAM ROAD TO TAXI RANK AT KILLARNEY AND RETURN 16 NYANGA - MOWBRAY _____ FROM TAXI RANK AT NYANGA, RIGHT INTO EMMS DRIVE, LEFT INTO TERMINUS ROAD, RIGHT INTO NY78, LEFT INTO NY5, RIGHT INTO NY6, LEFT INTO NY108, INTO KLIPFONTEIN ROAD WHICH BECOMES DURBAN ROAD TO TAXI RANK AT THE EASTERN SIDE OF MOWBRAY RAILWAY STATION MOWBRAY AND RETURN ALONG THE SAME ROUTE 17 NYANGA - CAPE TOWN _____ FROM TAXI RANK AT NYANGA, RIGHT INTO EMMS DRIVE, RIGHT INTO SITHANDATU STREET, LEFT INTO NTLANGANO STREET, INTO BORCHARDS QUARRY ROAD, LEFT ONTO N2, WHICH BECOMES SETTLERS WAY, EASTERN BOULEVARD, LEFT INTO OSWALD PIROW ROAD, RIGHT INTO TOP DECK CAPE TOWN RAILWAY STATION AND RETURN ALONG THE SAME ROUTE ADDITIONAL AUTHORITY _____ A53 NYANGA - UMTATA _____ FROM THE TAXI RANK IN NYANGA, INTO SITHANDDATU DRIVE, LEFT INTO ZWELITSHA DRIVE, LEFT INTO MILLER ROAD, RIGHT INTO OWEN ROAD, RIGHT INTO KLIPFONTEIN ROAD, LEFT INTO QUARRY ROAD, RIGHT INTO SETTLERS WAY (N2), LEFT ONTO R300, RIGHT ONTO N1, ALONG N1 TO BEAUFORT WEST, RIGHT ONTO R61, ALONG R61 TO ABERDEEN, LEFT ONTO R57 TO GRAAF-REINET, RIGHT ONTO R61 TO TAXI RANK IN UMTATA AND RETURN ALONG THE SAME ROUTE. A54 NYANGA - TELLE BRIDGE _____ FROM THE TAXI RANK IN NYANGA, INTO SITHANDDATU DRIVE, LEFT INTO ZWELITSHA DRIVE, LEFT INTO MILLER ROAD, RIGHT INTO OWEN ROAD, RIGHT INTO KLIPFONTEIN ROAD, LEFT INTO QUARRY ROAD, RIGHT INTO SETTLERS WAY (N2), LEFT ONTO R300, RIGHT ONTO N1, ALONG N1 TO COLESBERG, RIGHT ONTO R58 TO LADY GREY, RIGHT ONTO R393 TO STERKSPRUIT ONTO PALMIET AT TELLE BRIDGE AND RETURN ALONG THE SAME ROUTE. A55 NYANGA - KING WILLIAMSTOWN -------FROM THE TAXI RANK IN NYANGA, INTO SITHANDDATU DRIVE, LEFT INTO ZWELITSHA DRIVE, LEFT INTO MILLER ROAD, RIGHT INTO OWEN ROAD, RIGHT INTO KLIPFONTEIN ROAD, LEFT INTO QUARRY ROAD, RIGHT INTO SETTLERS WAY (N2), LEFT ONTO R300, RIGHT ONTO N1, ALONG N1 TO BEAUFORT WEST, RIGHT ONTO R61, ALONG R61 TO ABERDEEN, LEFT ONTO R57 TO GRAAF-REINET, RIGHT ONTO R63 TO KEISKAMMAHOEK, PROCEED ALONG R352 TO TANDALA, LEFT ONTO N2 TO KING WILLIAMS TOWN, RIGHT INTO WELLINGTON STREET TO TAXI RANK IN KING WILLIAMS TOWN AND RETURN ALONG

THE SAME ROUTE. A56 NYANGA - EAST LONDON _____ FROM THE TAXI RANK IN NYANGA, INTO SITHANDDATU DRIVE, LEFT INTO ZWELITSHA DRIVE, LEFT INTO MILLER ROAD, RIGHT INTO OWEN ROAD, RIGHT INTO KLIPFONTEIN ROAD, LEFT INTO QUARRY ROAD, RIGHT INTO SETTLERS WAY (N2), ALONG N2 TO EAST LONDON AND RETURN ALONG THE SAME ROUTE. 197 NYANGA - GAUTENG _____ FROM NYANGA TAXI RANK, TURN RIGHT INTO EMM'S DRIVE, TURN RIGHT INTO TERMINUS ROAD, TURN LEFT INTO NTLANGANISO ROAD, PROCEED STRAIGHT INTO M22, TURN RIGHT INTO R300, TURN RIGHT INTO N1 PAARL, INTO HUGUENOT TUNNEL, TNTO WORCESTER INTO TOUWS RIVER INTO N1 LAINGSBURG, INTO N1 BEAUFORT WEST, TNTO N1 THEE SISTERS, INTO N1 RICHMOND, INTO HANOVER INTO COLESBURG, TURN LEFT INTO N1 INTO BLOEMFONTEIN, TURN RIGHT INTO CHURCH STREET, PROCEED STRAIGHT INTO TAXI RANK IN BLOEMFONTEIN DROP-OFF BACK INTO CHURCH STREET, TURN RIGHT INTO N1 INTO N5 INTO WINBURG, TURN LEFT INTO N1 INTO VENTERSBURG, INTO KROONSTAD N1, INTO THE TOLLGATE INTO SMITH STREET AND RETURN RIGHT INTO WANDERES STREET TO TAXI RANK IN GAUTENG AND RETURN. OP.8244550. (2) KHUMALO MPUMELELO DANIEL MD ID NO 5605075840083. (3) DISTRICT: WYNBERG. POSTAL ADDRESS: 11 MENDELSON WAY, MANDALAY, 7785. (4) ADDITIONAL AUTHORITY, PERMIT NO. 1503222/9 FROM KHUMALO MPUMELELO DANIEL MD (13 X PASSENGERS, DISTRICT: WYNBERG). (5) 1 X 13 PASSENGERS. (6) THE CONVEYANCE OF TAXI PASSENGERS. (7) AUTHORITY: Permit No. 1503222/9 17 NYANGA - CAPE TOWN _____ FROM TAXI RANK AT NYANGA, RIGHT INTO EMMS DRIVE, RIGHT INTO SITHANDATU STREET, LEFT INTO NTLANGANO STREET, INTO BORCHARDS QUARRY ROAD, LEFT ONTO N2, WHICH BECOMES SETTLERS WAY, EASTERN BOULEVARD, LEFT INTO OSWALD PIROW ROAD, RIGHT INTO TOP DECK CAPE TOWN RAILWAY STATION AND RETURN. L68 SUBURBAN BLISS TO ATHLONE ------FROM TAXI RANK SITUATED AT SUBURBAN BLISS, LEFT INTO SYMPHONY ROAD, RIGHT INTO HINDLE ROAD, RIGHT ONTO R300, RIGHT ONTO N2 ALONG N2, LEFT INTO BORCHARDS QUARRY ROAD, RIGHT INTO NY108, INTO KLIPFONTEIN ROAD, LEFT INTO OLD KLIPFONTEIN ROAD TO INTERCHANGE ALONG THE RAILWAY STATION ATHLONE AND RETURN ALONG THE ROUTE SUBJECT TO THE CONDITION THAT NO PASSENGERS ARE LOADED IN DELFT & MAIN ROAD AFTER THE VEHICLE LEAVES SUBURBAN BLISS RANK. L69 SUBURBAN BLISS TO MOWBRAY _____ FROM TAXI RANK SITUATED AT SUBURBAN BLISS, LEFT INTO SYMPHONY ROAD, RIGHT INTO HINDLE ROAD, RIGHT ONTO R300, RIGHT ONTO N2, ALONG N2, LEFT INTO BORCHARDS QUARRY ROAD, RIGHT INTO NY108, INTO KLIPFONTEIN ROAD ALONG KLIPFONTEIN ROAD WHICH BECOMES DURBAN ROAD, INTO PETERS ROAD, MOWBRAY AND RETURN ALONG THE SAME ROUTE SUBJECT TO THE CONDITION THAT NO PASSENGERS ARE LOADED IN DELFT & MAIN ROAD AFTER THE VEHICLE LEAVES SURURBAN BLISS RANK.

LOADED IN DELFT & MAIN ROAD AFTER THE VEHICLE LEAVES SURURBAN BLISS RANK L70 SUBURBAN BLISS TO CAPE TOWN -----

FROM TAXI RANK SITUATED AT SUBURBAN BLISS, LEFT INTO SYMPHONY ROAD, RIGHT INTO HINDLE ROAD, RIGHT ONTO R300, RIGHT ONTO N2 ALL ALONG N2, LEFT INTO BORCHARDS QUARRY ROAD, RIGHT INTO NY108, INTO KLIPFONTEIN ROAD ALONG KLIPFONTEIN ROAD WHICH BECOMES DURBAN ROAD, MOWBRAY, RIGHT INTO MAIN ROAD WHICH BECOMES VICTORIA ROAD, ALONG VICTORIA ROAD WHICH BECOMES SIR LOWRY ROAD, RIGHT INTO OSWALD PIROW ROAD, LEFT ONTO THE CAPE TOWN STATION DECK DROP OFF AND RETURN ALONG THE SAME ROUTE SUBJECT TO THE CONDITION THAT NO PASSENGERS ARE LOADED IN DELFT & MAIN ROAD AFTER THE VEHICLE LEAVES SUBURBAN BLISS RANK. L71 SUBURBAN BLISS TO CAPE TOWN _____ FROM TAXI RANK SITUATED AT SUBURBAN BLISS, LEFT INTO SYMPHONY ROAD, RIGHT INTO HINDLE ROAD, RIGHT INTO R300, RIGHT ONTO N2 WHICH BECOMES SETTLERS WAY, EASTERN BOULEVARD, LEFT INTO OSWALD PIROW ROAD, RIGHT ONTO THE CAPE TOWN STATION DECK AND RETURN ALONG THE SAME ROUTE SUBJECT TO THE CONDITION THAT NO PASSENGERS ARE LOADED IN DELFT AND MAIN ROAD AFTER THE VEHICLE LEAVES SUBURBAN BLISS RANK. L72 SUBURBAN BLISS TO SEA POINT _____ FROM TAXI RANK AT SUBURBAN BLISS, LEFT INTO SYMPHONY ROAD, RIGHT INTO HINDLE ROAD, RIGHT INTO R300, RIGHT ONTO N2 ALL ALONG THE N2 WHICH BECOMES SETTLERS WAY, EASTERN BOULEVARD, LEFT INTO OSWALD PIROW, RIGHT ONTO CAPE TOWN STATION DECK, DROP OFF ONLY, THEN LEFT INTO OSWALD PIROW, LEFT INTO HERTZOG BOULEVARD, LEFT INTO HEERENGRACHT, RIGHT INTO HANS STRYDOM STREET, LEFT INTO HEERENGRACHT, RIGHT INTO STRAND STREET, RIGHT INTO CHIAPPINI STREET, LEFT INTO SOMERSET ROAD, ALONG SOMERSET ROAD WHICH BECOMES MAIN ROAD, SEA POINT TO REGENT STREET AROUND CIRCLE IN QUEENS ROAD, SEA POINT AND RETURN ALONG THE SAME ROUTE SUBJECT TO THE CONDITION THAT NO PASSENGERS ARE LOADED IN DELFT AND MAIN ROAD AFTER THE VEHICLE LEAVES SURBURBAN BLISS RANK. K76 SUBURBAN BLISS TO KILLARNEY _____ FROM TAXI RANK AT SUBURBAN BLISS, LEFT INTO SYMPHONY ROAD, RIGHT INTO HINDLE ROAD, RIGHT INTO R300, RIGHT INTO N2, RIGHT INTO VANGUARD DRIVE, LEFT AT OFF RAMP INTO BOSMANSDAM ROAD, PROCEED ALONG BOSMANSDAM ROAD, RIGHT INTO MARINE TO BLUE PETER HOTEL, BLAAUWBERG, PROCEED ALONG MARINE DRIVE TΟ MELKBOSSTRAND, PROCEED OVER R27, WEST COAST ROAD TO N7, RIGHT INTO N7 TO THE POTSDAM ROAD TO TAXI RANK AT KILLARNEY AND RETURN ALONG THE SAME ROUTE SUBJECT TO THE CONDITION THAT NO PASSENGERS ARE LOADED IN DELFT AND MAIN ROAD AFTER THE VEHICLE LEAVES SURBURBAN BLISS RANK. ADDITIONAL AUTHORITY _____ A53 NYANGA - UMTATA _____ FROM THE TAXI RANK IN NYANGA, INTO SITHANDDATU DRIVE, LEFT INTO ZWELITSHA DRIVE, LEFT INTO MILLER ROAD, RIGHT INTO OWEN ROAD, RIGHT INTO KLIPFONTEIN ROAD, LEFT INTO QUARRY ROAD, RIGHT INTO SETTLERS WAY (N2), LEFT ONTO R300,

RIGHT ONTO N1, ALONG N1 TO BEAUFORT WEST, RIGHT ONTO R61, ALONG R61 TO ABERDEEN, LEFT ONTO R57 TO GRAAF-REINET, RIGHT ONTO R61 TO TAXI RANK IN UMTATA AND RETURN ALONG THE SAME ROUTE. A54 NYANGA - TELLE BRIDGE _____ FROM THE TAXI RANK IN NYANGA, INTO SITHANDDATU DRIVE, LEFT INTO ZWELITSHA DRIVE, LEFT INTO MILLER ROAD, RIGHT INTO OWEN ROAD, RIGHT INTO KLIPFONTEIN ROAD, LEFT INTO QUARRY ROAD, RIGHT INTO SETTLERS WAY (N2), LEFT ONTO R300. RIGHT ONTO N1, ALONG N1 TO COLESBERG, RIGHT ONTO R58 TO LADY GREY, RIGHT ONTO R393 TO STERKSPRUIT ONTO PALMIET AT TELLE BRIDGE AND RETURN ALONG THE SAME ROUTE. A55 NYANGA - KING WILLIAMSTOWN FROM THE TAXI RANK IN NYANGA, INTO SITHANDDATU DRIVE, LEFT INTO ZWELITSHA DRIVE, LEFT INTO MILLER ROAD, RIGHT INTO OWEN ROAD, RIGHT INTO KLIPFONTEIN ROAD, LEFT INTO QUARRY ROAD, RIGHT INTO SETTLERS WAY (N2), LEFT ONTO R300, RIGHT ONTO N1, ALONG N1 TO BEAUFORT WEST, RIGHT ONTO R61, ALONG R61 TO ABERDEEN, LEFT ONTO R57 TO GRAAF-REINET, RIGHT ONTO R63 TO KEISKAMMAHOEK, PROCEED ALONG R352 TO TANDALA, LEFT ONTO N2 TO KING WILLIAMS TOWN, RIGHT INTO WELLINGTON STREET TO TAXI RANK IN KING WILLIAMS TOWN AND RETURN ALONG THE SAME ROUTE. A56 NYANGA - EAST LONDON _____ FROM THE TAXI RANK IN NYANGA, INTO SITHANDDATU DRIVE, LEFT INTO ZWELITSHA DRIVE, LEFT INTO MILLER ROAD, RIGHT INTO OWEN ROAD, RIGHT INTO KLIPFONTEIN ROAD, LEFT INTO QUARRY ROAD, RIGHT INTO SETTLERS WAY (N2), ALONG N2 TO EAST LONDON AND RETURN ALONG THE SAME ROUTE. OP.8244739. (2) SINTSILI ZAKUTHINI Z ID NO 5903035735083. (3) DISTRICT: WYNBERG. POSTAL ADDRESS: T227 SITE B, COSA STREET, KHAYELITSHA, 7784 C/O CODETA - KHAYELITSHA CODETA KUWAIT RANK; SOLOMON, TSHUKU AVE; TRUST FUND OFFICE, SITE C; KHAYELITSHA, 7784. (4) ADDITIONAL AUTHORITY, PERMIT NO. 1509753/10 FROM SINTSILI ZAKUTHINI Z (14 X PASSENGERS, DISTRICT: WYNBERG). (5) 1 X 14 PASSENGERS. (6) THE CONVEYANCE OF TAXI PASSENGERS. (7) AUTHORITY: Permit No. 1509753/10 132 KHAYELITSHA - BELLVILLE FROM TAXI RANK AT KHAYELITSHA, LEFT AT TRAFFIC SIGNAL, LEFT ONTO N2, PROCEED ALONG N2, LEFT AT R300 OFF-RAMP, ALONG R300 TOWARDS BELLVILLE, LEFT AT KUILSRIVER / BELLVILLE OFF-RAMP, LEFT INTO STRAND STREET, WHICH BECOMES VOORTREKKER ROAD BELLVILLE, LEFT INTO MODDERDAM ROAD, RIGHT INTO BELRAIL ROAD TO BELLVILLE TAXI RANK BELLVILLE AND RETURN ALONG THE SAME ROUTE. ADDITIONAL AUTHORITY ------L80 KHAYELITSHA - WILLOWVALE _____


FROM TAXI RANK AT THE TREK GARAGE IN LANSDOWNE ROAD KHAYELITSHA, LEFT TNTO MEW WAY, LEFT ONTO R300, ONTO N1 ALONG N1 TO BEAUFORT WEST, INTO DONKIN STREET, RIGHT INTO VOORTREKKER STREET, INTO R61, ALONG R61 TO ABERDEEN, LEFT ONTO R57 TO GRAAFF REINET, THEN ALONG THE R61 TO QUEENSTOWN, COFIMVABA, TSOMO, NGQAMAKHWE, BUTTERWORTH, IDUTYWA STRAIGHT TO WILLOWVALE AND RETURN. 537 KHAYELITSHA - EAST LONDON FROM THE TREK GARAGE IN LANSDOWNE ROAD KHAYELITSHA, LEFT INTO MEW WAY, LEFT ONTO N2, LEFT ONTO R300, ONTO N1, ALONG N1 UNTIL BEAUFORT WEST, RIGHT INTO R61, ALONG R61 TOWARDS GRAAFF REINETTE, TURN RIGHT TO PORT ELIZABETH, THROUGH JANSENVILLE, SOMERSET EAST, ADELAIDE, FORT BEAUFORT, MADALA, ALICE. KING WILLIAMS TOWN TO EAST LONDON AND RETURN ALONG THE SAME ROUTE. C38 KHAYELITSHA - QUEENSTOWN _____ FROM THE TAXI RANK AT THE TREK GARAGE IN LANSDOWNE ROAD KHAYELITSHA, LEFT INTO MEW WAY, LEFT ONTO R300, ONTO N1, ALONG N1 TO BEAUFORT WEST, INTO DONKIN STREET, RIGHT INTO VOORTREKKER STREET, INTO R61, ALONG R61 TO ABERDEEN, LEFT ONTO R57 TO GRAAFF REINET, THEN ALONG THE R61 TO QUEENSTOWN, RIGHT INTO ROBERTSON ROAD, RIGHT INTO CALDERWOOD STREET TO TAXI RANK IN CALDERWOOD STREET QUEENSTOWN AND RETURN ALONG THE SAME ROUTE. F55 KHAYELITSHA - KING WILLIAMSTOWN _____ FROM TAXI RANK AT THE TREK GARAGE IN KHAYELITSHA, INTO LANSDOWNE ROAD, LEFT INTO MEW WAY, RIGHT ONTO N2, ALONG N2 TO KING WILLIAMSTOWN AND RETURN ALONG THE SAME ROUTE. L79 KHAYELITSHA - LADY FRERE _____ FROM TAXI RANK AT THE TREK GARAGE IN LANSDOWNE ROAD KHAYELITSHA, LEFT TNTO MEW WAY, LEFT ONTO R300, ONTO N1 ALONG N1 TO BEAUFORT WEST INTO DONKIN STREET, RIGHT INTO VOORTREKKER STREET, INTO R61, ALONG R61 TO ABERDEEN, LEFT ONTO R57 TO GRAAF REINET, THEN ALONG THE R61 TO QUEENSTOWN, STRAIGHT TO LADY FRERE AND RETURN THE SAME ROUTE. E9 KHAYELITSHA - EAST LONDON _____ FROM TAXI RANK AT THE TREK GARAGE IN KHAYELITSHA, INTO LANSDOWNE ROAD, LEFT INTO MEW WAY, RIGHT ONTO N2, ALONG N2 TO KING WILLIAMSTOWN, ALONG N2 TO THE AMALINDA OFF-RAMP IN EAST LONDON, PROCEED ALONG THE OFF-RAMP TO THE STOP STREET, TURN RIGHT INTO VOORTREKKER ROAD AND PROCEED ALONG VOORTREKKER ROAD WHICH BECOMES AMALINDA MAIN ROAD TO THE FRERE HOSPITAL, TURN RIGHT INTO LENNOX ROAD AND PROCEED TO THE 4 WAY STOP AT THE ORIENTAL PLAZA, PROCEED ALONG MILNER ROAD TO THE STOP STREET, TURN RIGHT INTO ST. JOHN'S ROAD TO THE ROBOT, THEN TURN LEFT INTO NORTH WEST EXPRESS WAY, PROCEED ALONG NORTH WEST EXPRESS WAY WHICH BECOMES BUFFALO STREET, TURN INTO EAST LONDON TAXI CITY RANK AND RETURN.

E98 KHAYELITSHA - UMTATA

FROM THE TAXI RANK AT THE TREK GARAGE IN LANSDOWNE ROAD KHAYELITSHA, LEFT INTO MEW WAY, LEFT ONTO R300, ONTO N1, ALONG N1 TO BEAUFORT WEST, INTO DONKIN STREET, RIGHT INTO VOORTREKKER STREET, INTO R61, ALONG R61 TO ABERDEEN, LEFT ONTO R57 TO GRAAFF REINET, THEN ALONG THE R61 TO QUEENSTOWN, RIGHT INTO ROBERTSON ROAD, RIGHT INTO CALDERWOOD STREET TO TAXI RANK IN CALDERWOOD STREET QUEENSTOWN, INTO R61 TO TAXI RANK IN UMTATA AND RETURN ALONG THE SAME ROUTE. 060 KHAYELITSHA - MDANTSANE _____ FROM KHAYELITSHA LEFT INTO MEW WAY, LEFT ONTO R300, RIGHT ONTO N1 ALONG N1 TO BEAUFORT WEST RIGHT ONTO R61 TO ABERDEEN, RIGHT ONTO R63 TO KEISKAMMAHOEK, PROCEED ALONG R352 TO TANDALA, LEFT ONTO N2 TO KING WILLIAMS TOWN, RIGHT INTO WELLINGTON STREET TO TAXI RANK IN KING WILLIAMS TOWN, MDANTSANE AND RETURN THE SAME ROUTE. 061 KHAYELITSHA - MDANTSANE _____ FROM KHAYELITSHA LEFT INTO MEW WAY, RIGHT ONTO N2, PAST SOMERSET WEST, GRABOUW, CALEDON, SWELLENDAM, RIVERSDALE, GEORGE, KNYSNA, HUMANSDORP, PORT ELIZABETH, GRAHAMSTOWN TO FISH RIVER NEAR PEDDIE AND RAY TO KING WILLIAMS TOWN MDANTSANE AND RETURN THE SAME ROUTE. E97 KHAYELITSHA - MDANTSANE ------FROM TAXI RANK AT THE TREK GARAGE IN KHAYELITSHA, INTO LANSDOWNE ROAD, LEFT INTO MEW WAY, RIGHT ONTO N2, ALONG N2 TO PORT ELIZABETH, INTO R72, ALONG R72 TO TAXI RANK IN MDANTSANE AND RETURN ALONG THE SAME ROUTE SUBJECT TO THE CONDITION THAT ON THE FORWARD JOURNEY NO PASSENGERS ARE PICKED -UP AFTER LEAVING KHAYELITSHA AND ON THE RETURN JOURNEY NO PASSENGERS ARE DROPPED-OFF BEFORE REACHING KHAYELITSHA. M51 KHAYELITSHA - MATATIELE _____ FROM TAXI RANK AT THE TREK GARAGE IN LANSDOWNE ROAD KHAYELITSHA, LEFT INTO MEW-WAY, LEFT ONTO R300, ONTO N1 ALONG N1 TO BEAUFORT WEST, INTO DONKIN STREET, RIGHT INTO VOORTREKKER STREET, INTO R61 TO ABERDEEN, LEFT ONTO R57 TO GRAAF REINET, LEFT ONTO N10 TO MIDDELBURG, LEFT ONTO R58 TO STEYNSBURG, MOLTENO, DORDRECHT, ELLIOT, INDWE, MACLAER, MOUNT FLETCHER STRAIGHT TO MATATIELE AND RETURN THE SAME ROUTE. E20 KHAYELITSHA - TSOLO _____ FROM TAXI RANK AT THE TREK GARAGE KHAYELITSHA, INTO LANSDOWNE ROAD, LEFT INTO MEW WAY, LEFT ONTO N2, ALONG N2, LEFT ONTO R300 TOWARDS N1, ONTO N1, ALONG N1 TO RICHMOND, RIGHT ONTO R398, ALONG R398 TO MIDDELBURG, ONTO R56, ALONG R56 TO INDWE, RIGHT ONTO R396, ALONG R396 TO TAXI RANK AT TSOLO AND RETURN ALONG THE SAME ROUTE. F61 KHAYELITSHA - TELLE BRIDGE _____ FROM TAXI RANK AT TREK GARAGE IN LANSDOWNE ROAD KHAYELITSHA, LEFT INTO MEW

WAY, LEFT ONTO N2, ALONG N2 TO R300, ONTO R300 TO N1, ONTO N1 TO COLESBERG. RIGHT ONTO R58 TO LADY GREY, RIGHT ONTO R393 TO STERKSPRUIT ONTO PALMIET AΤ TELLE BRIDGE AND RETURN ALONG THE SAME ROUTE. KHAYELITSHA - EAST LONDON _____ FROM KHAYELITSHA, LEFT ONTO R300, ONTO N1, ALONG N1, TO BEAUFORT WEST, RIGHT INTO R61 TOWARDS GRAAF REINET, PEASTON, THROUGH JANSENVILLE, SOMERSET, BISHO, MDANTSANE, EAST LONDON AND RETURN THE SAME ROUTE. KHAYELITSHA - JOHNANNESBURG _____ FROM KHAYELITSHA INTO MEW WAY, RIGHT INTO N2 LEFT TO R300 ONTO N1 ALONG Ν1 TO LAINGSBURG, BEAUFORT WEST STRAIGHT INTO N1, THREE SISTER, TURN LEFT N12 VICTORIA WEST BRITSTOWN, HOPE TOWN, BLOEMHOF, KIMBERLEY, WARRENTON, HOPSTAD, VENTERSDORP, POTCHEFSTROOM, JOHANNESBURG AND RETURN. OP.8244740. (2) MALAWANA NONDUMISO MAVIS NM ID NO 6212270782084. (3) DISTRICT: WYNBERG. POSTAL ADDRESS: 33 MIDAS CRESCENT, OAK GLEN, BELLVILLE, 7530 C/O CODETA - KHAYELITSHA CODETA KUWAIT RANK; SOLOMON, TSHUKU AVE; TRUST FUND OFFICE, SITE C; KHAYELITSHA, 7784. (4) ADDITIONAL AUTHORITY, PERMIT NO. 1760606/1 FROM MALAWANA NONDUMISO MAVIS NM (15 X PASSENGERS, DISTRICT: WYNBERG). (5) 1 X 15 PASSENGERS. (6) THE CONVEYANCE OF TAXI PASSENGERS. (7) AUTHORITY: Permit No. 1760606/1 KHAYELITSHA - BELLVILLE 132 _____ FROM KHAYELITSHA TAXI RANK LEFT AT TRAFFIC SIGNAL, LEFT ONTO N2, PROCEED ALONG N2, LEFT AT R300 TOWARDS BELLVILLE, LEFT AT KUILSRIVIER/BELLVILLE OFF RAMP. LEFT IN STRAND STREET, VOORTREKKER ROAD, BELLVILLE LEFT INTO CHARL MALAN STREET TO BELLVILLE TAXI RANK AND RETURN. KUWAIT - HARARE E79 _____ FROM SITE C KUWAIT RANK LEFT INTO SOLOMON TSHUKU LEFT INTO MAPHONGWANA AVENUE RIGHT INTO LANSDOWNE ROAD VIA LUZUKO AND DRIFTSAND OLD FAURE ROAD BACK INTO LANSDOWNE ROAD RIGHT INTO SPINE ROAD LEFT INTO NTLAZANE ROAD RIGHT INTO STEVE BIKO ROAD LEFT INTO BUKWAYO ROAD RIGHT INTO NCUMO ROAD RIGHT INTO FUNZA STREET VIA KUYASA INTO WALTER SISULU ROAD VIA MAKAYA OSCAR MPETHA INTO TAMBO ROAD INTO BATANDWA NDONDO ROAD TO HARARE AND RETURN VIA THE SAME ROUTE. KUWAIT - MAKAYA E80 _____ FROM SITE C KUWAIT RANK LEFT INTO SOLOMON TSHUKU LEFT INTO MAPHONGWANA AVENUE RIGHT INTO LANSDOWNE ROAD VIA LUZUKO AND DRIFTSAND OLD FAURE BACK INTO LANSDOWNE ROAD RIGHT INTO MEW WAY LEFT INTO PAMA ROAD RIGHT INTO KUSASA ROAD INTO MAKABENI ROAD LEFT INTO SPINE ROAD INTO LWANDLE DRIVE INTO ALBERTINA SISULU INTO MONGEZI ROAD INTO LAWULO RIGHT TO LANSDOWNE INTO TUTU AVENUE RIGHT INTO LANSDOWNE ROAD LEFT INTO LINDELA ROAD TO MAKAZA AND RETURN VIA THE SAME ROUTE. KUWAIT - MACASSAR E81 ------

CONTINUES ON PAGE 482—PART 4



FROM SITE C KUWAIT RANK RIGHT INTO SOLOMON TSHUKU LEFT INTO LANSDOWNE ROAD RIGHT INTO MEW WAY LEFT INTO PAMA ROAD LEFT INTO BONGA DRIVE (M45) INTO SULANI DRIVE INTO NYATHI AVENUE INTO LANSDOWNE ROAD RIGHT INTO FUKUTHA ROAD INTO CEKETHA ROAD TO MACASSAR AND RETURN VIA THE SAME ROUTE. ADDITIONAL AUTHORITY ------L80 KHAYELITSHA - WILLOWVALE _____ FROM TAXI RANK AT THE TREK GARAGE IN LANSDOWNE ROAD KHAYELITSHA, LEFT INTO MEW WAY, LEFT ONTO R300, ONTO N1 ALONG N1 TO BEAUFORT WEST, INTO DONKIN STREET, RIGHT INTO VOORTREKKER STREET, INTO R61, ALONG R61 TO ABERDEEN, LEFT ONTO R57 TO GRAAFF REINET, THEN ALONG THE R61 TO QUEENSTOWN, COFIMVABA, TSOMO, NGQAMAKHWE, BUTTERWORTH, IDUTYWA STRAIGHT TO WILLOWVALE AND RETURN. 537 KHAYELITSHA - EAST LONDON _____ FROM THE TREK GARAGE IN LANSDOWNE ROAD KHAYELITSHA, LEFT INTO MEW WAY, LEFT ONTO N2, LEFT ONTO R300, ONTO N1, ALONG N1 UNTIL BEAUFORT WEST, RIGHT INTO R61, ALONG R61 TOWARDS GRAAFF REINETTE, TURN RIGHT TO PORT ELIZABETH, THROUGH JANSENVILLE, SOMERSET EAST, ADELAIDE, FORT BEAUFORT, MADALA, ALTCE. KING WILLIAMS TOWN TO EAST LONDON AND RETURN ALONG THE SAME ROUTE. C38 KHAYELITSHA - QUEENSTOWN FROM THE TAXI RANK AT THE TREK GARAGE IN LANSDOWNE ROAD KHAYELITSHA, LEFT INTO MEW WAY, LEFT ONTO R300, ONTO N1, ALONG N1 TO BEAUFORT WEST, INTO DONKIN STREET, RIGHT INTO VOORTREKKER STREET, INTO R61, ALONG R61 TO ABERDEEN, LEFT ONTO R57 TO GRAAFF REINET, THEN ALONG THE R61 TO QUEENSTOWN, RIGHT INTO ROBERTSON ROAD, RIGHT INTO CALDERWOOD STREET TO TAXI RANK IN CALDERWOOD STREET QUEENSTOWN AND RETURN ALONG THE SAME ROUTE. F55 KHAYELITSHA - KING WILLIAMSTOWN FROM TAXI RANK AT THE TREK GARAGE IN KHAYELITSHA, INTO LANSDOWNE ROAD, LEFT INTO MEW WAY, RIGHT ONTO N2, ALONG N2 TO KING WILLIAMSTOWN AND RETURN ALONG THE SAME ROUTE. L79 KHAYELITSHA - LADY FRERE FROM TAXI RANK AT THE TREK GARAGE IN LANSDOWNE ROAD KHAYELITSHA, LEFT INTO MEW WAY, LEFT ONTO R300, ONTO N1 ALONG N1 TO BEAUFORT WEST INTO DONKIN STREET, RIGHT INTO VOORTREKKER STREET, INTO R61, ALONG R61 TO ABERDEEN, LEFT ONTO R57 TO GRAAF REINET, THEN ALONG THE R61 TO QUEENSTOWN, STRAIGHT TO LADY FRERE AND RETURN THE SAME ROUTE. E9 KHAYELITSHA - EAST LONDON _____ FROM TAXI RANK AT THE TREK GARAGE IN KHAYELITSHA, INTO LANSDOWNE ROAD, LEFT INTO MEW WAY, RIGHT ONTO N2, ALONG N2 TO KING WILLIAMSTOWN, ALONG N2 TO THE

AMALINDA OFF-RAMP IN EAST LONDON, PROCEED ALONG THE OFF-RAMP TO THE STOP STREET, TURN RIGHT INTO VOORTREKKER ROAD AND PROCEED ALONG VOORTREKKER ROAD WHICH BECOMES AMALINDA MAIN ROAD TO THE FRERE HOSPITAL, TURN RIGHT INTO LENNOX ROAD AND PROCEED TO THE 4 WAY STOP AT THE ORIENTAL PLAZA, PROCEED ALONG MILNER ROAD TO THE STOP STREET, TURN RIGHT INTO ST. JOHN'S ROAD TO THE ROBOT, THEN TURN LEFT INTO NORTH WEST EXPRESS WAY, PROCEED ALONG NORTH WEST EXPRESS WAY WHICH BECOMES BUFFALO STREET, TURN INTO EAST LONDON TAXI CITY RANK AND RETURN. E98 KHAYELITSHA - UMTATA ------FROM THE TAXI RANK AT THE TREK GARAGE IN LANSDOWNE ROAD KHAYELITSHA, LEFT INTO MEW WAY, LEFT ONTO R300, ONTO N1, ALONG N1 TO BEAUFORT WEST, INTO DONKIN STREET, RIGHT INTO VOORTREKKER STREET, INTO R61, ALONG R61 TO ABERDEEN, LEFT ONTO R57 TO GRAAFF REINET, THEN ALONG THE R61 TO OUEENSTOWN, RIGHT INTO ROBERTSON ROAD, RIGHT INTO CALDERWOOD STREET TO TAXI RANK IN CALDERWOOD STREET QUEENSTOWN, INTO R61 TO TAXI RANK IN UMTATA AND RETURN ALONG THE SAME ROUTE. 060 KHAYELITSHA - MDANTSANE _____ FROM KHAYELITSHA LEFT INTO MEW WAY, LEFT ONTO R300, RIGHT ONTO N1 ALONG Ν1 TO BEAUFORT WEST RIGHT ONTO R61 TO ABERDEEN, RIGHT ONTO R63 TO KEISKAMMAHOEK, PROCEED ALONG R352 TO TANDALA, LEFT ONTO N2 TO KING WILLIAMS TOWN, RIGHT INTO WELLINGTON STREET TO TAXI RANK IN KING WILLIAMS TOWN, MDANTSANE AND RETURN THE SAME ROUTE. 061 KHAYELITSHA - MDANTSANE _____ FROM KHAYELITSHA LEFT INTO MEW WAY, RIGHT ONTO N2, PAST SOMERSET WEST, GRABOUW, CALEDON, SWELLENDAM, RIVERSDALE, GEORGE, KNYSNA, HUMANSDORP, PORT ELIZABETH, GRAHAMSTOWN TO FISH RIVER NEAR PEDDIE AND RAY TO KING WILLIAMS TOWN MDANTSANE AND RETURN THE SAME ROUTE. E97 KHAYELITSHA - MDANTSANE _____ FROM TAXI RANK AT THE TREK GARAGE IN KHAYELITSHA, INTO LANSDOWNE ROAD, LEFT INTO MEW WAY, RIGHT ONTO N2, ALONG N2 TO PORT ELIZABETH, INTO R72, ALONG R72 TO TAXI RANK IN MDANTSANE AND RETURN ALONG THE SAME ROUTE SUBJECT TO THE CONDITION THAT ON THE FORWARD JOURNEY NO PASSENGERS ARE PICKED -UP AFTER LEAVING KHAYELITSHA AND ON THE RETURN JOURNEY NO PASSENGERS ARE DROPPED-OFF BEFORE REACHING KHAYELITSHA. M51 KHAYELITSHA - MATATIELE _____ FROM TAXI RANK AT THE TREK GARAGE IN LANSDOWNE ROAD KHAYELITSHA, LEFT INTO MEW-WAY, LEFT ONTO R300, ONTO N1 ALONG N1 TO BEAUFORT WEST, INTO DONKIN STREET, RIGHT INTO VOORTREKKER STREET, INTO R61 TO ABERDEEN, LEFT ONTO R57 TO GRAAF REINET, LEFT ONTO N10 TO MIDDELBURG, LEFT ONTO R58 TO STEYNSBURG, MOLTENO, DORDRECHT, ELLIOT, INDWE, MACLAER, MOUNT FLETCHER STRAIGHT TO MATATIELE AND RETURN THE SAME ROUTE. E20 KHAYELITSHA - TSOLO

FROM TAXI RANK AT THE TREK GARAGE KHAYELITSHA, INTO LANSDOWNE ROAD, LEFT INTO MEW WAY, LEFT ONTO N2, ALONG N2, LEFT ONTO R300 TOWARDS N1, ONTO N1, ALONG N1 TO RICHMOND, RIGHT ONTO R398, ALONG R398 TO MIDDELBURG, ONTO R56, ALONG R56 TO INDWE, RIGHT ONTO R396, ALONG R396 TO TAXI RANK AT TSOLO AND RETURN ALONG THE SAME ROUTE. F61 KHAYELITSHA - TELLE BRIDGE _____ FROM TAXI RANK AT TREK GARAGE IN LANSDOWNE ROAD KHAYELITSHA, LEFT INTO MEW WAY, LEFT ONTO N2, ALONG N2 TO R300, ONTO R300 TO N1, ONTO N1 TO COLESBERG, RIGHT ONTO R58 TO LADY GREY, RIGHT ONTO R393 TO STERKSPRUIT ONTO PALMIET AТ TELLE BRIDGE AND RETURN ALONG THE SAME ROUTE. KHAYELITSHA - EAST LONDON _____ FROM KHAYELITSHA, LEFT ONTO R300, ONTO N1, ALONG N1, TO BEAUFORT WEST, RIGHT INTO R61 TOWARDS GRAAF REINET, PEASTON, THROUGH JANSENVILLE, SOMERSET, BISHO, MDANTSANE, EAST LONDON AND RETURN THE SAME ROUTE. KHAYELITSHA - JOHNANNESBURG _____ FROM KHAYELITSHA INTO MEW WAY, RIGHT INTO N2 LEFT TO R300 ONTO N1 ALONG Ν1 TO LAINGSBURG, BEAUFORT WEST STRAIGHT INTO N1, THREE SISTER, TURN LEFT N12 VICTORIA WEST BRITSTOWN, HOPE TOWN, BLOEMHOF, KIMBERLEY, WARRENTON, HOPSTAD, VENTERSDORP, POTCHEFSTROOM, JOHANNESBURG AND RETURN. OP.8244762. (2) BLOM SANELE S ID NO 8103205563087. (3) DISTRICT: WYNBERG. POSTAL ADDRESS: NO 1180, NEW CROSS ROADS, NYANGA, 7755. (4) ADDITIONAL AUTHORITY, PERMIT NO. 1760272/4 FROM BLOM SANELE S (13 X PASSENGERS, DISTRICT: WYNBERG). (5) 1 X 13 PASSENGERS. (6) THE CONVEYANCE OF TAXI PASSENGERS. (7) AUTHORITY: Permit No. 1760272/4 M74 GUGULETU - MOWBRAY _____ FROM TAXI RANK AT EYONA, RIGHT INTO NY1, LEFT INTO KLIPFONTEIN ROAD, ALONG KLIPFONTEIN ROAD WHICH BECOMES DURBAN ROAD INTO PETERS ROAD AT THE EASTERN SIDE OF MOWBRAY AND RETURN. D16 GUGULETU - CAPE TOWN _____ FROM TAXI RANK AT EYONA GUGULETU, RIGHT INTO NY1, LEFT INTO KLIPFONTEIN ROAD, INTO DURBAN ROAD, INTO ST PETERS ROAD, RIGHT INTO MAIN ROAD MOWBRAY, ALONG MAIN ROAD WHICH BECOMES VICTORIA ROAD, WHICH BECOMES SIR LOWRY ROAD, RIGHT INTO OSWALD PIROW STREET, LEFT INTO TOP DECK CAPE TOWN RAILWAY STATION CAPE TOWN AND RETURN ALONG THE SAME ROUTE. J80 GUGULETU - KILLARNEY VIA MELKBOSSTRAND _____ FROM EYONA RANK GUGULETU, RIGHT INTO NY1, LEFT INTO NY108, RIGHT INTO DUINEFONTEIN, LEFT INTO N2, RIGHT INTO VANGUARD DRIVE, LEFT INTO BOSMANSDAM ROAD, RIGHT INTO MONTAGUE DRIVE, RIGHT INTO KOEBERG ROAD, LEFT INTO BLAAUWBERG ROAD, RIGHT INTO MARINE DRIVE TO BLUE PETER HOTEL, BLAAUWBERG

PROCEED ALONG MARINE DRIVE WHICH BECOMES OTTO DU PLESSIS DRIVE TO MELKBOSSTRAND, PROCEED OVER THE R27 WEST COAST ROAD TO N7, TURN RIGHT AT N7 ALONG N7 TO POTSDAM ROAD, RIGHT INTO POTSDAM ROAD TO TAXI RANK AT KILLARNEY AND RETURN ALONG THE SAME ROUTE. C16 GUGULETU - CAPE TOWN _____ FROM EYONA TAXI RANK AT GUGULETU, RIGHT INTO NY 1, LEFT INTO KLIPFONTEIN ROAD, RIGHT INTO DUINEFONTEIN ROAD, LEFT INTO N2 WHICH BECOMES SETTLERS WAY, ALONG EASTERN BOULEVARD, LEFT INTO OSWALD PIROW ROAD, RIGHT TO TOP DECK CAPE TOWN RAILWAY STATION AND RETURN ALONG THE SAME ROUTE. ADDITIONAL AUTHORITY _____ G90 GUGULETU - EAST LONDON _____ FROM GUGULETU, EYONA, RIGHT INTO NY1, RIGHT INTO NY108, LEFT INTO NTLANGANISO ROAD, RIGHT INTO THE N2, LEFT INTO THE R300, RIGHT INTO THE Ν1 TO BEAUFORT WEST, TURN ONTO R61 TO ABERDEEN, THEN PROCEED ALONG N9, THROUGH GRAAFF-REINET TO N9/R61, TURN-OFF, PROCEED ALONG R61 TO CRADOCK. AT CRADOCK TURN ONTO N10 AND PROCEED ALONG N10 TOWARDS COOKHOUSE, THEN TURN ONTO R63 PASSING THROUGH BEDFORD, ADELAIDE, FORT BEAUFORT, ALICE, KING WILLIAMS TOWN, PROCEED ALONG ALEXANDER ROAD WHICH BECOMES N2, CONTINUE ALONG N2 TO THE AMALINDA OFF-RAMP, TURN-OFF ONTO THE AMALINDA OFF-RAMP TO THE STOP STREET, TURN RIGHT INTO VOORTREKKER ROAD AND PROCEED ALONG VOORTREKKER ROAD WHICH BECOMES AMALINDA MAIN ROAD TO THE FRERE HOSPITAL, TURN RIGHT INTO LENNOX ROAD TO THE 4 WAY STOP AT THE ORIENTAL PLAZA, PROCEED THROUGH THE 4 WAY STOP ALONG MILNER ROAD TO THE STOP STREET, TURN RIGHT INTO ST JOHN'S ROAD TO THE ROBOT, THEN TURN LEFT INTO NORTH WEST EXPRESS WAY, WHICH BECOMES BUFFALO STREET, TURN INTO EAST LONDON TAXI CITY RANK AND RETURN ALONG THE SAME ROUTE. K79 GUGULETU - KEISKAMMAHOEK _____ FROM EYONA TAXI RANK AT GUGULETU RIGHT INTO NY1, LEFT INTO KLIPFONTEIN ROAD, RIGHT INTO DUINEFONTEIN ROAD, RIGHT INTO N2 ALONG N2 LEFT INTO R300 ALONG R300 TO N1 TOWARDS PAARL, ALONG N1 TO BEAUFORT WEST INTO DONKIN STREET, RIGHT INTO R61 ALONG R61 TO ABERDEEN, GRAAFF REINET, RIGHT INTO SOMERSET EAST INTO FORT BEAUFORT, ALICE LEFT TO KEISKAMMAHOEK AND RETURN. F95 GUGULETU - UMTATA _____ FROM EYONA TAXI RANK IN GUGULETU, RIGHT INTO NYL, LEFT INTO KLIPFONTEIN ROAD, RIGHT INTO DUINEFONTEIN ROAD, RIGHT ONTO N2, ALONG N2, LEFT ONTO R300 , ALONG R300 TO NI TOWARDS PAARL. ALONG NI TO BEAUFORT WEST. INTO DONKIN STREET, RIGHT INTO R61 TO ABERDEEN, LEFT ONTO R57. ALONG R57 ТΟ QUEENSTOWN. INTO R61. ALONG R61 TO TAXI RANK IN UMTATA AND RETURN ALONG THE SAME ROUTE. OP.8244763. (2) MALAWANA NONDUMISO MAVIS NM ID NO 6212270782084. (3) DISTRICT: WYNBERG. POSTAL ADDRESS: 33 MIDAS CRESCENT, OAK GLEN,

BELLVILLE, 7530 C/O CODETA - KHAYELITSHA CODETA KUWAIT RANK; SOLOMON,

TSHUKU AVE; TRUST FUND OFFICE, SITE C; KHAYELITSHA, 7784. (4) ADDITIONAL AUTHORITY, PERMIT NO. 1758830/1 FROM MALAWANA NONDUMISO MAVIS NM (13 X PASSENGERS, DISTRICT: WYNBERG). (5) 1 X 13 PASSENGERS. (6) THE CONVEYANCE OF TAXI PASSENGERS. (7) AUTHORITY: Permit No. 1758830/1 132 KHAYELITSHA -BELLVILLE -----FROM KHAYELITSHA TAXI RANK LEFT AT TRAFFIC SIGNAL, LEFT ONTO N2, PROCEED ALONG N2, LEFT AT R300 TOWARDS BELLVILLE, LEFT AT KUILSRIVER/BELLVILLE OFF RAMP, LEFT IN STRAND STREET, WHICH BECOMES VOORTREKKER ROAD, BELLVILLE LEFT INTO CHARL MALAN STREET TO BELLVILLE TAXI RANK AND RETURN ALONG THE SAME ROUTE. E79 KUWAIT - HARARE _____ FROM SITE C KUWAIT TAXI RANK, LEFT INTO SOLOMON TSHUKU, LEFT INTO MAPHONGWANA AVENUE, RIGHT INTO LANSDOWNE ROAD, VIA LUZUKO AND DRIFSAN OLD FAURE ROAD, BACK INTO LANSDOWNE ROAD, RIGHT INTO SPINE ROAD, LEFT INTO NTLAZANE ROAD, RIGHT INTO STEVE BIKO ROAD, LEFT INTO BUKWAYO ROAD, RIGHT INTO NCUMA ROAD, RIGHT INTO FUNZA STREET VIA KUYASA INTO WALTER SISULU ROAD VIA MAKAYA OSCAR MPETHA INTO TAMBO ROAD INTO BATANDWA NDONDO ROAD TO HARARE AND RETURN VIA THE SAME ROUTE. E80 KUWAIT - MAKAYA _____ FROM SITE C KUWAIT TAXI RANK, LEFT INTO SOLOMON TSHUKU, LEFT INTO MAPHONGWANA AVENUE, RIGHT INTO LANSDOWNE ROAD, VIA LUZUKO AND DRIFTSAND OLD FAURE BACK INTO LANSDOWNE ROAD, RIGHT INTO MEW WAY, LEFT INTO PAMA ROAD, RIGHT INTO KUSASA ROAD, INTO MAKABENI ROAD, LEFT INTO SPINE ROAD INTO LWANDLE DRIVE, INTO ALBERTINA SISULU, INTO MONGEZI ROAD, INTO LAWULO, RIGHT TO LANSDOWNE, INTO TUTU AVENUE, RIGHT INTO LANSDOWNE ROAD, LEFT INTO LINDELA ROAD TO MAKAZA AND RETURN VIA THE SAME ROUTE. E81 KUWAIT - MACASSAR ------FROM SITE C KUWAIT TAXI RANK, RIGHT INTO SOLOMON TSUKU, LEFT INTO LANSDOWNE ROAD, RIGHT, INTO MEW WAY, LEFT INTO PAMA ROAD, LEFT INTO BONGA DRIVE (M45) INTO SULANI DRIVE, INTO NYATHI AVENUE INTO LANSDOWNE ROAD, RIGHT INTO FUKUTHA ROAD INTO CEKETHA ROAD TO MACASSAR AND RETURN VIA THE SAME ROUTE. ADDITIONAL AUTHORITY _____ L80 KHAYELITSHA - WILLOWVALE ------FROM TAXI RANK AT THE TREK GARAGE IN LANSDOWNE ROAD KHAYELITSHA, LEFT TNTO MEW WAY, LEFT ONTO R300, ONTO N1 ALONG N1 TO BEAUFORT WEST, INTO DONKIN STREET, RIGHT INTO VOORTREKKER STREET, INTO R61, ALONG R61 TO ABERDEEN, LEFT ONTO R57 TO GRAAFF REINET, THEN ALONG THE R61 TO QUEENSTOWN, COFIMVABA, TSOMO, NGQAMAKHWE, BUTTERWORTH, IDUTYWA STRAIGHT TO WILLOWVALE AND RETURN. 537 KHAYELITSHA - EAST LONDON _____

FROM THE TREK GARAGE IN LANSDOWNE ROAD KHAYELITSHA, LEFT INTO MEW WAY, LEFT ONTO N2, LEFT ONTO R300, ONTO N1, ALONG N1 UNTIL BEAUFORT WEST, RIGHT INTO R61, ALONG R61 TOWARDS GRAAFF REINETTE, TURN RIGHT TO PORT ELIZABETH, THROUGH JANSENVILLE, SOMERSET EAST, ADELAIDE, FORT BEAUFORT, MADALA, ALTCE. KING WILLIAMS TOWN TO EAST LONDON AND RETURN ALONG THE SAME ROUTE. C38 KHAYELITSHA - QUEENSTOWN _____ FROM THE TAXI RANK AT THE TREK GARAGE IN LANSDOWNE ROAD KHAYELITSHA, LEFT INTO MEW WAY, LEFT ONTO R300, ONTO N1, ALONG N1 TO BEAUFORT WEST, INTO DONKIN STREET, RIGHT INTO VOORTREKKER STREET, INTO R61, ALONG R61 TO ABERDEEN, LEFT ONTO R57 TO GRAAFF REINET, THEN ALONG THE R61 TO QUEENSTOWN, RIGHT INTO ROBERTSON ROAD, RIGHT INTO CALDERWOOD STREET TO TAXI RANK IN CALDERWOOD STREET QUEENSTOWN AND RETURN ALONG THE SAME ROUTE. F55 KHAYELITSHA - KING WILLIAMSTOWN _____ FROM TAXI RANK AT THE TREK GARAGE IN KHAYELITSHA, INTO LANSDOWNE ROAD, LEFT INTO MEW WAY, RIGHT ONTO N2, ALONG N2 TO KING WILLIAMSTOWN AND RETURN ALONG THE SAME ROUTE. L79 KHAYELITSHA - LADY FRERE ------FROM TAXI RANK AT THE TREK GARAGE IN LANSDOWNE ROAD KHAYELITSHA, LEFT TNTO MEW WAY, LEFT ONTO R300, ONTO N1 ALONG N1 TO BEAUFORT WEST INTO DONKIN STREET, RIGHT INTO VOORTREKKER STREET, INTO R61, ALONG R61 TO ABERDEEN, LEFT ONTO R57 TO GRAAF REINET, THEN ALONG THE R61 TO QUEENSTOWN, STRAIGHT TO LADY FRERE AND RETURN THE SAME ROUTE. E9 KHAYELITSHA - EAST LONDON _____ FROM TAXI RANK AT THE TREK GARAGE IN KHAYELITSHA, INTO LANSDOWNE ROAD, LEFT INTO MEW WAY, RIGHT ONTO N2, ALONG N2 TO KING WILLIAMSTOWN, ALONG N2 TO THE AMALINDA OFF-RAMP IN EAST LONDON, PROCEED ALONG THE OFF-RAMP TO THE STOP STREET, TURN RIGHT INTO VOORTREKKER ROAD AND PROCEED ALONG VOORTREKKER ROAD WHICH BECOMES AMALINDA MAIN ROAD TO THE FRERE HOSPITAL, TURN RIGHT INTO LENNOX ROAD AND PROCEED TO THE 4 WAY STOP AT THE ORIENTAL PLAZA, PROCEED ALONG MILNER ROAD TO THE STOP STREET, TURN RIGHT INTO ST. JOHN'S ROAD TO THE ROBOT, THEN TURN LEFT INTO NORTH WEST EXPRESS WAY, PROCEED ALONG NORTH WEST EXPRESS WAY WHICH BECOMES BUFFALO STREET, TURN INTO EAST LONDON TAXI CITY RANK AND RETURN. E98 KHAYELITSHA - UMTATA _____ FROM THE TAXI RANK AT THE TREK GARAGE IN LANSDOWNE ROAD KHAYELITSHA, LEFT INTO MEW WAY, LEFT ONTO R300, ONTO N1, ALONG N1 TO BEAUFORT WEST, INTO DONKIN STREET, RIGHT INTO VOORTREKKER STREET, INTO R61, ALONG R61 TO ABERDEEN, LEFT ONTO R57 TO GRAAFF REINET, THEN ALONG THE R61 TO QUEENSTOWN, RIGHT INTO ROBERTSON ROAD, RIGHT INTO CALDERWOOD STREET TO TAXI RANK IN CALDERWOOD STREET QUEENSTOWN, INTO R61 TO TAXI RANK IN UMTATA AND RETURN ALONG THE SAME ROUTE.

060 KHAYELITSHA - MDANTSANE FROM KHAYELITSHA LEFT INTO MEW WAY, LEFT ONTO R300, RIGHT ONTO N1 ALONG Ν1 TO BEAUFORT WEST RIGHT ONTO R61 TO ABERDEEN, RIGHT ONTO R63 TO KEISKAMMAHOEK, PROCEED ALONG R352 TO TANDALA, LEFT ONTO N2 TO KING WILLIAMS TOWN, RIGHT INTO WELLINGTON STREET TO TAXI RANK IN KING WILLIAMS TOWN, MDANTSANE AND RETURN THE SAME ROUTE. 061 KHAYELITSHA - MDANTSANE _____ FROM KHAYELITSHA LEFT INTO MEW WAY, RIGHT ONTO N2, PAST SOMERSET WEST, GRABOUW, CALEDON, SWELLENDAM, RIVERSDALE, GEORGE, KNYSNA, HUMANSDORP, PORT ELIZABETH, GRAHAMSTOWN TO FISH RIVER NEAR PEDDIE AND RAY TO KING WILLIAMS TOWN MDANTSANE AND RETURN THE SAME ROUTE. E97 KHAYELITSHA - MDANTSANE _____ FROM TAXI RANK AT THE TREK GARAGE IN KHAYELITSHA, INTO LANSDOWNE ROAD, LEFT INTO MEW WAY, RIGHT ONTO N2, ALONG N2 TO PORT ELIZABETH, INTO R72, ALONG R72 TO TAXI RANK IN MDANTSANE AND RETURN ALONG THE SAME ROUTE SUBJECT TO THE CONDITION THAT ON THE FORWARD JOURNEY NO PASSENGERS ARE PICKED -UP AFTER LEAVING KHAYELITSHA AND ON THE RETURN JOURNEY NO PASSENGERS ARE DROPPED-OFF BEFORE REACHING KHAYELITSHA. M51 KHAYELITSHA - MATATIELE _____ FROM TAXI RANK AT THE TREK GARAGE IN LANSDOWNE ROAD KHAYELITSHA, LEFT INTO MEW-WAY, LEFT ONTO R300, ONTO N1 ALONG N1 TO BEAUFORT WEST, INTO DONKIN STREET, RIGHT INTO VOORTREKKER STREET, INTO R61 TO ABERDEEN, LEFT ONTO R57 TO GRAAF REINET, LEFT ONTO N10 TO MIDDELBURG, LEFT ONTO R58 TO STEYNSBURG, MOLTENO, DORDRECHT, ELLIOT, INDWE, MACLAER, MOUNT FLETCHER STRAIGHT TO MATATIELE AND RETURN THE SAME ROUTE. E20 KHAYELITSHA - TSOLO ------FROM TAXI RANK AT THE TREK GARAGE KHAYELITSHA, INTO LANSDOWNE ROAD, LEFT INTO MEW WAY, LEFT ONTO N2, ALONG N2, LEFT ONTO R300 TOWARDS N1, ONTO N1, ALONG N1 TO RICHMOND, RIGHT ONTO R398, ALONG R398 TO MIDDELBURG, ONTO R56, ALONG R56 TO INDWE, RIGHT ONTO R396, ALONG R396 TO TAXI RANK AT TSOLO AND RETURN ALONG THE SAME ROUTE. F61 KHAYELITSHA - TELLE BRIDGE _____ FROM TAXI RANK AT TREK GARAGE IN LANSDOWNE ROAD KHAYELITSHA, LEFT INTO MEW WAY, LEFT ONTO N2, ALONG N2 TO R300, ONTO R300 TO N1, ONTO N1 TO COLESBERG, RIGHT ONTO R58 TO LADY GREY, RIGHT ONTO R393 TO STERKSPRUIT ONTO PALMIET AΤ TELLE BRIDGE AND RETURN ALONG THE SAME ROUTE. KHAYELITSHA - EAST LONDON _____ FROM KHAYELITSHA, LEFT ONTO R300, ONTO N1, ALONG N1, TO BEAUFORT WEST, RIGHT INTO R61 TOWARDS GRAAF REINET, PEASTON, THROUGH JANSENVILLE, SOMERSET, BISHO, MDANTSANE, EAST LONDON AND RETURN THE SAME ROUTE.

KHAYELITSHA - JOHNANNESBURG _____ FROM KHAYELITSHA INTO MEW WAY, RIGHT INTO N2 LEFT TO R300 ONTO N1 ALONG N1TO LAINGSBURG, BEAUFORT WEST STRAIGHT INTO N1, THREE SISTER, TURN LEFT N12 VICTORIA WEST BRITSTOWN, HOPE TOWN, BLOEMHOF, KIMBERLEY, WARRENTON, HOPSTAD, VENTERSDORP, POTCHEFSTROOM, JOHANNESBURG AND RETURN. OP.8244776. (2) BLOM SANELE S ID NO 8103205563087. (3) DISTRICT: WYNBERG. POSTAL ADDRESS: NO 1180, NEW CROSS ROADS, NYANGA, 7755. (4) ADDITIONAL AUTHORITY, PERMIT NO. 1777627/1 FROM BLOM SANELE S (15 X PASSENGERS, DISTRICT: WYNBERG). (5) 1 X 15 PASSENGERS. (6) THE CONVEYANCE OF TAXI PASSENGERS. (7) AUTHORITY: Permit No. 1777627/1 D16 GUGULETU - CAPE TOWN FROM TAXI RANK AT EYONA GUGULETHU, RIGHT INTO NY1, LEFT INTO KLIPFONTEIN ROAD, INTO DURBAN ROAD, INTO ST PETERS ROAD, RIGHT INTO MAIN ROAD, MOWBRAY, ALONG MAIN ROAD WHICH BECOMES VICTORIA ROAD, WHICH BECOMES SIR LOWRY ROAD, RIGHT INTO SIR LOWRY ROAD, RIGHT INTO OSWALD PIROW STREET, LEFT INTO TOP DECK CAPE TOWN RAILWAY STATION CAPE TOWN AND RETURN ALONG THE SAME ROUTE GUGULETU - KILLARNEY VIA MELKBOSSTRAND J80 _____ FROM EYONA RANK GUGULETU, RIGHT INTO NY1, LEFT INTO NY108, RIGHT INTO DUINEFONTEIN, LEFT INTO N2, RIGHT INTO VANGUARD DRIVE, LEFT INTO BOSMANSDAM ROAD, RIGHT INTO MONTAGUE DRIVE, RIGHT INTO KOEBERG ROAD, LEFT INTO BLAAUWBERG ROAD, RIGHT INTO MARINE DRIVE TO BLUE PETER HOTEL, BLAAUWBERG PROCEED ALONG MARINE DRIVE WHICH BECOMES OTTO DU PLESSIS DRIVE TO MELKBOSSTRAND, PROCEED OVER THE R27 WEST COAST ROAD TO N7, TURN RIGHT AT N7 ALONG N7 TO POTSDAM ROAD, RIGHT INTO POTSDAM ROAD TO TAXI RANK AT KILLARNEY AND RETURN ALONG THE SAME ROUTE. C16 GUGULETU - CAPE TOWN _____ FROM EYONA TAXI RANK AT GUGULETU, RIGHT INTO NY 1, LEFT INTO KLIPFONTEIN ROAD, RIGHT INTO DUINEFONTEIN ROAD, LEFT INTO N2 WHICH BECOMES SETTLERS WAY, ALONG EASTERN BOULEVARD, LEFT INTO OSWALD PIROW ROAD, RIGHT TO TOP DECK CAPE TOWN RAILWAY STATION AND RETURN ALONG THE SAME ROUTE M74 GUGULETU - MOWBRAY _____ FROM TAXI RANK AT EYONA, RIGHT INTO NY1, LEFT INTO KLIPFONTEIN ROAD, ALONG KLIPFONTEIN ROAD WHICH BECOMES DURBAN ROAD INTO PETERS ROAD AT THE EASTERN SIDE OF MOWBRAY AND RETURN. ADDITIONAL AUTHORITY _____ G90 GUGULETU - EAST LONDON FROM GUGULETU, EYONA, RIGHT INTO NY1, RIGHT INTO NY108, LEFT INTO NTLANGANISO ROAD, RIGHT INTO THE N2, LEFT INTO THE R300, RIGHT INTO THE Ν1 TO BEAUFORT WEST, TURN ONTO R61 TO ABERDEEN, THEN PROCEED ALONG N9, THROUGH

GRAAFF-REINET TO N9/R61, TURN-OFF, PROCEED ALONG R61 TO CRADOCK. AT CRADOCK TURN ONTO N10 AND PROCEED ALONG N10 TOWARDS COOKHOUSE, THEN TURN ONTO R63 PASSING THROUGH BEDFORD, ADELAIDE, FORT BEAUFORT, ALICE, KING WILLIAMS TOWN, PROCEED ALONG ALEXANDER ROAD WHICH BECOMES N2, CONTINUE ALONG N2 TO THE AMALINDA OFF-RAMP, TURN-OFF ONTO THE AMALINDA OFF-RAMP TO THE STOP STREET, TURN RIGHT INTO VOORTREKKER ROAD AND PROCEED ALONG VOORTREKKER ROAD WHICH BECOMES AMALINDA MAIN ROAD TO THE FRERE HOSPITAL, TURN RIGHT INTO LENNOX ROAD TO THE 4 WAY STOP AT THE ORIENTAL PLAZA, PROCEED THROUGH THE 4 WAY STOP ALONG MILNER ROAD TO THE STOP STREET, TURN RIGHT INTO ST JOHN'S ROAD TO THE ROBOT, THEN TURN LEFT INTO NORTH WEST EXPRESS WAY, WHICH BECOMES BUFFALO STREET, TURN INTO EAST LONDON TAXI CITY RANK AND RETURN ALONG THE SAME ROUTE. K79 GUGULETU - KEISKAMMAHOEK _____ FROM EYONA TAXI RANK AT GUGULETU RIGHT INTO NY1, LEFT INTO KLIPFONTEIN ROAD, RIGHT INTO DUINEFONTEIN ROAD, RIGHT INTO N2 ALONG N2 LEFT INTO R300 ALONG R300 TO N1 TOWARDS PAARL, ALONG N1 TO BEAUFORT WEST INTO DONKIN STREET, RIGHT INTO R61 ALONG R61 TO ABERDEEN, GRAAFF REINET, RIGHT INTO SOMERSET EAST INTO FORT BEAUFORT, ALICE LEFT TO KEISKAMMAHOEK AND RETURN. F95 GUGULETU - UMTATA _____ FROM EYONA TAXI RANK IN GUGULETU, RIGHT INTO NYL, LEFT INTO KLIPFONTEIN ROAD, RIGHT INTO DUINEFONTEIN ROAD, RIGHT ONTO N2, ALONG N2, LEFT ONTO R300 ALONG R300 TO NI TOWARDS PAARL. ALONG NI TO BEAUFORT WEST.INTO DONKIN STREET, RIGHT INTO R61 TO ABERDEEN, LEFT ONTO R57. ALONG R57 TO QUEENSTOWN. INTO R61.ALONG R61 TO TAXI RANK IN UMTATA AND RETURN ALONG THE SAME ROUTE. OP.8245252. (2) MQHELE WEZILE JULIUS WJ ID NO 6406145749084. (3) DISTRICT: BELLVILLE. POSTAL ADDRESS: E560 GILI STREET, KHAYELITSHA, 7784. (4) ADDITIONAL AUTHORITY, PERMIT NO. 1789121/2 FROM MQHELE WEZILE JULIUS WJ (14 X PASSENGERS, DISTRICT: BELLVILLE). (5) 1 X 14 PASSENGERS. (6) THE CONVEYANCE OF TAXI PASSENGERS. (7) AUTHORITY: Permit No. 1789121/2 4 BELLVILLE - MOWBRAY _____ FROM THE TAXI RANK AT BELLVILLE, RIGHT INTO CHARL MALAN STREET, RIGHT TNTO BELRAIL ROAD, RIGHT INTO MODDERDAM ROAD WHICH BECOMES DUINEFONTEIN ROAD, RIGHT INTO KLIPFONTEIN ROAD, ALONG KLIPFONTEIN ROAD WHICH BECOMES DURBAN ROAD TO TAXI RANK AT MOWBRAY RAILWAY STATION AND RETURN ALONG THE SAME ROUTE. ADDITIONAL AUTHORITY _____ 1 BELLVILLE - DURBANVILLE ------FROM TAXI RANK AT BELLVILLE, LEFT INTO STATION ROAD, RIGHT INTO DURBAN ROAD WHICH BECOMES WILLIE VAN SCHOOR ROAD, LEFT INTO BILL BEZUIDENHOUT ROAD, RIGHT INTO TYGER VALLEY CENTRE, RIGHT INTO OLD OAK ROAD, LEFT INTO DURBANVILLE ROAD, RIGHT INTO WELLINGTON ROAD, LEFT INTO NEW STREET, RIGHT INTO DURBANVILLE TAXI RANK AND RETURN ALONG THE SAME ROUTE.

175 BELLVILLE - EVERSDAL

------FROM TAXI RANK IN BELLVILLE, INTO CHARL MALAN STREET, RIGHT INTO VOORTREKKER ROAD, LEFT WITH OLD PAARL ROAD, LEFT INTO BILL BEZUDENHOUT AVE, RIGHT INTO SUIKERBOSSIE STREET, LEFT INTO OLD OAK ROAD, RIGHT INTO PANORAMA ROAD, LEFT INTO MOUNTAINVIEW, RIGHT INTO EDELWEIS STREET, RIGHT INTO KENDAL ROAD, RIGHT INTO SONDAL CROSS EVERSDAL ROAD INTO MOPANIE STREET, LEFT TNTO BETHANIE STREET, RIGHT INTO VYEBOOM STREET, EVERSDAL AND RETURN AS FOLLOW: RIGHT INTO HEBRON STREET CROSS EVERSDAL ROAD, INTO CHANTELEUR CROSS MOUNTANVIEW INTO PANORAM ROAD CROSS OLD PAARL ROAD, INTO SONNEBLOM STREET, LEFT INTO BILL BEZUIDENHOUT, RIGHT INTO OLD PAARL ROAD, RIGHT INTO VOORTREKKER ROAD, LEFT INTO CHARL MALAN STREET TO TAXI RANK IN BELLVILLE RAILWAY STATION. 601 BELLVILLE - WELGEMOED FROM TAXI RANK AT BELLVILLE, INTO STATION ROAD, RIGHT INTO DURBAN ROAD, LEFT INTO AJ WEST ROAD, LEFT INTO MARKET STREET, RIGHT INTO LANDROS STREET, LEFT INTO VOORTREKKER ROAD, RIGHT INTO LINCOLN AVE, LEFT INTO FRANS CONRADIE DRIVE, RIGHT INTO MIKE PIENAAR DRIVE, LEFT AT KARL BREMER TO DROP-OFF AND PICK-UP, LEFT INTO MIKE PIENAAR, INTO JIP DE JAGER DRIVE, RIGHT INTO VAN RIEBEECKHOF ROAD TO WELGEDACHT, WELGEMOED TO DROP-OFF AND PICK-UP ONLY AND RETURN ALONG THE SAME ROUTE. H56 BELLVILLE - HERMANUS FROM TAXI RANK AT BELLVILLE CHARL MALAN STREET RIGHT INTO VOORTREKKER STREET RIGHT INTO R300 LEFT INTO N2 ALONG N2 TO SOMERSET WEST, GRABOUW, BOTRIVER LEFT INTO HAWSTON, ZWELIHLENA HERMANUS TAXI RANK AND RETURN ALONG THE SAME ROUTE. H57 BELLVILLE - WORCESTER _____ FROM TAXI RANK AT BELLVILLE LEFT INTO CHARL MALAN STREET RIGHT INTO VOORTREKKER STREET LEFT INTO R300 KUILSRIVER NATIONAL ROAD RIGHT N1 PASS PAARL TILL FIRST ROBOT TILL WORCESTER TURN RIGHT INTO BRANDWEG ROAD ALONG RABIE AVE LEFT INTO TULBACH STREET TILL TAXI RANK AT THE CORNER OF BARING AND TULBACH STREEET AT WORCESTER AND RETURN ALONG THE SAME ROUTE. P55 BELLVILLE - TYGER VALLEY MALL VIA TYGER WATERFRONT _____ FROM BELLVILLE PUBLIC TRANSPORT INTERCHANGE, LEFT INTO BELLRAIL ROAD, RIGHT INTO CHARL MALAN, LEFT VOORTREKKER ROAD, RIGHT INTO DURBAN ROAD, LEFT INTO BILL BEZUIDENHOUT, RIGHT INTO FRANS CONRADIE, (DROP OFF ONLY AT WOODBRIDGE SHOPPING CENTRE AND TYGER WATERFRONT AREA, RIGHT INTO TYGER VALLEY MALL AND RETURN ALONG THE SAME ROUTE. P56 BELLVILLE - VREDEKLOOF _____ FROM BELLVILLE PUBLIC TRANSPORT INTERCHANGE, BELLRAIL ROAD, LEFT MODDERDAM ROAD, RIGHT VOORTREKKER ROAD, LEFT INTO OLD PAARL, LEFT INTO BILL

BEZUIDENHOUT, RIGHT INTO SUIKERBOSSIE ROAD, LEFT INTO OLD OAK, RIGHT INTO EVERSDAL/STELLENRYK, RIGHT INTO DE BRON, RIGHT INTO VREDEKLOOF, LEFT INTO BOULEVARD ROAD, RIGHT INTO DE BRON ROAD AND RETURN ALONG THE SAME ROUTE. 074 BELLVILLE - CERES _____ FROM BELLVILLE TAXI RANK CHARL MALAN ROAD, VOORTREKKER ROAD, R300, N1, KLAPMUTS ROAD TO WELLINGTON ROAD, R303 PAST HERMON, TULBAGH, WOLSELY TO CERES AND RETURN ALONG THE SAME ROUTE. DROP OFF ONLY. BELLVILLE - UMTATA _____ FROM BELLVILLE TAXI RANK, CHARL MALAN VIA R300, N1, PAARL, WORCESTER, LAINGSBURG, BEAUFORT WEST, R61, GRAAF REINET, CRADOCK, TARKASTAD, QUEENSTOWN, COFIMVABA, NGCOBO TO UMTATA AND RETURN. BELLVILLE - UMTATA _____ FROM BELLVILLE TAXI RANK, CHARL MALAN VIA R300, N1, PAARL, WORCESTERM LAINGSBURG, BEAUFORT WEST, R61, GRAAF REINET, RIGHT PEARSTON, SOMERSET WEST, FORT BEAUFORT, ADELAIDE, BEDFORD, ALICE, KING WILLIAMS TOWN TO EAST LONDON AND RETURN. OP.8245254. (2) MASANGWENI MILDRED NOKWANDA MN ID NO 7207100539083. (3) DISTRICT: BELLVILLE. POSTAL ADDRESS: 13145 MILDRED STREET, WALLACEDENE, KRAAIFONTEIN, 7570. (4) ADDITIONAL AUTHORITY, PERMIT NO. 603750/6 FROM MASANGWENI MILDRED NOKWANDA MN (14 X PASSENGERS, DISTRICT: BELLVILLE). (5) 1 X 14 PASSENGERS. (6) THE CONVEYANCE OF TAXI PASSENGERS. (7) AUTHORITY: Permit No. 603750/6 01 BELLVILLE - DURBANVILLE _____ FROM TAXI RANK AT BELLVILLE, LEFT INTO STATION ROAD, RIGHT INTO DURBAN ROAD WHICH BECOMES WILLIE VAN SCHOOR ROAD, LEFT INTO BILL BEZUIDENHOUT ROAD, RIGHT INTO TYGER VALLEY CENTRE, RIGHT INTO OLD OAK ROAD, LEFT INTO DURBANVILLE ROAD, RIGHT INTO WELLINGTON ROAD, LEFT INTO NEW STREET, RIGHT INTO DURBANVILLE TAXI RANK AND RETURN. 40 BELLVILLE - WALLACEDENE _____ FROM TAXI RANK AT BELLVILLE RAILWAY STATION, RIGHT INTO CHARL MALAN STREET, RIGHT INTO VOORTREKKER ROAD, LEFT INTO OLD PAARL ROAD PAST BRACKENFELL, NORTHPINE, SCOTTSDENE TO WALLACEDENE TURN-OFF, TO TAXI RANK WALLACEDENE AND RETURN ALONG THE SAME ROUTE. 405 BELLVILLE - BLOEKOMBOS _____ FROM BELLVILLE TAXI RANK BELLVILLE, INTO CHARL MALAN STREET, RIGHT INTO VOORTREKKER ROAD, LEFT INTO OLD PAARL ROAD, RIGHT INTO BOTFONTEIN ROAD, LEFT INTO BOESAK STREET, RIGHT INTO FIRST GATE AT WALLACEDENE, INTO SECOND GATE AT BLOEKOMBOS AND RETURN ALONG THE SAME ROUTE. 602 BELLVILLE - WELGEMOED _____ FROM TAXI RANK AT BELLVILLE, INTO STATION ROAD, RIGHT INTO DURBAN ROAD, LEFT INTO A J WEST ROAD, LEFT INTO MARKET STREET, RIGHT INTO LANDROS STREET, LEFT INTO VOORTREKKER ROAD, RIGHT INTO LINCOLN AVE, LEFT INTO HENDRIK VERVOED ROAD, RIGHT INTO JIP DE JAGER DRIVE, RIGHT INTO VAN RIEBEECKHOF ROAD TO WELGEDACHT WELGEMOED TO DROP OFF AND PICK UP AND

RETURN

ALONG THE SAME ROUTE. 175 BELLVILLE - EVERSDAL _____ VANAF TAXI STAANPLEK TE BELLVILE, IN CHARL MALANSTRAAT, REGS IN VOORTREKKERWEG, LINKS MET OU PAARLWEG, LINKS IN BILL BEZUIDENHOUT RYLAAN, REGS IN SUIKERBOSSIESTRAAT, LINKS IN OLD OAKWEG, REGS IN PANORAMAWEG, LINKS IN MOUNTAINVIEW, REGS IN EDELWEISSTRAAT, REGS IN KENDALWEG, REGS IN SONDAL OOR EVERSDALWEG IN MOPANIESTRAAT, LINKS IN BETHANIESTRAAT, REGS IN VYEBOOMSTRAAT EVERSDAL EN TERUG SOOS VOLG: REGS IN HEBRONSTRAAT, OOR EVERSDALWEG, IN CHANTELEUR OOR MOUNTAINVIEW IN PANORAMAWEG, OOR OLD OAKWEG, IN SONNEBLOMSTRAAT, LINKS IN BEZUIDENHOUT RYLAAN, REGS IN OU PAARLWEG, REGS IN VOORTREKKERWEG, LINKS IN CHARL MALANSTRAAT NA STAANPLEK TE BELLVILLE SPOORWEGSTASIE. H57 BELLVILLE - WORCESTER VANAF HUURMOTORSTAANPLEK TE BELLVILLE, LINKS IN CHARL MALANSTRAAT, REGS ΤN VOORTREKKERSTRAAT, LINKS IN R300, KUILSRIVIER SEIWEG REGS N1 VERBY PAARL TOT BY EERSTE ROBOT BY WORCESTER WAAR REGS GEDRAAI WORD IN BRANDWAGHTWEG, LANGS RABIELAAN, LINKS IN TULBAGHSTRAAT TOT BY HUURMOTORSTAANPLEK TE HOEK VAN BARING & TULBAGHSTRATE TE WORCESTER EN TERUG. ADDITIONAL AUTHORITY _____ H56 BELLVILLE - HERMANUS _____ FROM TAXI RANK AT BELLVILLE CHARL MALAN STREET RIGHT INTO VOORTREKKER STREET RIGHT INTO R300 LEFT INTO N2 ALONG N2 TO SOMERSET WEST, GRABOUW, BOTRIVER LEFT INTO HAWSTON, ZWELIHLENA HERMANUS TAXI RANK AND RETURN ALONG THE SAME ROUTE. Q74 BELLVILLE - CERES _____ FROM BELLVILLE TAXI RANK CHARL MALAN ROAD, VOORTREKKER ROAD, R300, N1, KLAPMUTS ROAD TO WELLINGTON ROAD, R303 PAST HERMON, TULBAGH, WOLSELY TO CERES AND RETURN ALONG THE SAME ROUTE. DROP OFF ONLY. N73 BELLVILLE - DU NOON _____ FROM BELLVILLE TAXI RANK INTO CHARL MALAN LEFT INTO VOORTREKKER RIGHT TNTO DURBAN ROAD INTO FRANS CONRADIE INTO MCINTYRE, INTO PLATTEKLOOF ROAD INTO POTSDAM INTO DU NOON TAXI RANK AND RETURN ALONG THE SAME ROUTE. K91 BELLVILLE - GEORGE _____ FROM BELLVILLE INTERCHANGE, RIGHT INTO VOORTREKKER ROAD, R300, N2, SOMERSET WEST, GRABOUW, CALEDON, HEIDELBERG, MOSSELBAY TO GEORGE TAXI RANK AND RETURN ALONG THE SAME ROUTE. BELLVILLE - ROBERTSON FROM BELLVILLE VIA R300, RIGHT N1, PAARL, WORCESTER, RIGHT TO ROBERTSON TAXI RANK AND RETURN. BELLVILLE - ASHTON _____ BELLVILLE VIA R300, N1, PAARL, WORCESTER RIGHT ROBERTSON TO ASHTON TAXI

RANK AND RETURN.

OP.8246007. (2) KHUMALO MPUMELELO DANIEL MD ID NO 5605075840083. (3) DISTRICT: CAPE TOWN. POSTAL ADDRESS: 11 MENDELSON WAY, MANDALAY, 7785. (4) NEW APPLICATION. (5) 1 X 15 PASSENGERS. (6) THE CONVEYANCE OF TAXI PASSENGERS. (7) AUTHORITY: 122 DU NOON - JOE SLOVO PARK ***** FROM DU NOON TAXI RANK, LEFT INTO POTSDAM ROAD WHICH BECOMES KOEBERG ROAD LEFT INTO RACECOURSE ROAD, THEN RIGHT INTO OMURAMBA ROAD THEN RIGHT INTO FREEDOM WAY, AND LEFT INTO KOEBERG ROAD TILL CENTRE POINT, MILNERTON AND RETURN ALONG THE SAME ROUTE. 121 DU NOON - MONTAGUE GARENDS FROM DU NOON TAXI RANK, LEFT INTO POTSDAM ROAD, WHICH BECOMES KOEBERG ROAD, THEN LEFT INTO MONTAGUE DRIVE, MONTAGUE AND RETURN ALONG THE SAME ROUTE. F27 DU NOON - FRANKDALE ****** FROM TAXI RANK IN DU NOON, LEFT INTO POTSDAM ROAD, LEFT INTO N7, ALONG THE N7, LEFT INTO FRANKDALE AND RETURN ALONG THE SAME ROUTE. SUBJECT TO THE CONDITION THAT ON THE FORWARD JOURNEY, ONCE THE VEHICLE HAS LEFT DU NOON NO FURTHER PASSENGERS WILL BE PICKED UP AND ON THE RETURN JOURNEY NO PASSNGERS TO BE DROPPED OFF BEFORE REACHING DU NOON. F26 DU NOON - MAITLAND RAILWAY STATION MAITLAMD FROM TAXI RANK IN DU NOON, LEFT INTO POTSDAM ROAD, WHICH BECOMES KOEBERG ROAD, ALONG KOEBERG ROAD, LEFT INTO CORONATION ROAD, RIGHT INTO STATION ROAD TO MAITLAND RAILWAY STATION, MAITLAND AND RETURN ALONG THE SAME ROUTE SUBJECT TO THE CONDITION THAT ON THE RORWARD JOURNEY ONCE THE VEHICLE HAS LEFT DU NOON NO FURTHER PASSENGERS WILL BE PICKED UP AND ON THE RETURN JOURNEY NO PASSENGERS TO BE DROPPED OFF BEFORE REACHING DU NOON. 119 DU NOON - TABLE VIEW MELKBOSSTRAND FROM TAXI RANK DU NOON, LEFT INTO POTSDAM ROAD, RIGHT INTO BLAAUWBERG ROAD THEN RIGHT INTO MARINE DRIVE WHICH BECOMES OTTO DU PLESSIS DRIVE, TILL 6TH AVENUE, MELKBOSSTRAND AND RETURN ALONG THE SAME ROUTE. 120 DU NOON - TABLE VIEW MELKBOSSTRAND FROM TAXI RANK DU NOON, LEFT INTO POTSDAM ROAD, RIGHT INTO BLAAWBERG ROAD, THEN RIGHT INTO MARINE DRIVE, WHICH BECOMES OTTO DU PLESSIS DRIVE TILL 6TH AVENUE, MELKBOSSTRAND THEN PROCEED ALONG OTTO DU PLESSIS DRIVE, TILL R27 WEST COAST ROAD, PROCEED OVER R27 WEST COAST ROAD, TILL N7 INTERSECTION THEN TURN RIGHT INTO N7, THEN RIGHT INTO POTSDAM ROAD TO DU NOON RANK. F25 DU NOON - BOTHASIG FROM TAXI RANK IN DU NOON, LEFT INTO POTSDAM ROAD, INTO KOEBERG ROAD LEFT INTO MONTAGUE DRIVE, LEFT INTO BOSMANSDAM ROAD, LEFT INTO VRYBURGER ROAD ТΟ

BOTHASIG SHOPPING CENTRE BOTHASIG AND RETURN ALONG THE SAME SUBJECT TO THE CONDITION THAT ON THE FORWARD JOURNEY ONE THE VEHICLE HAS LEFT DU NOON NO PASSENGERS TO BE DROPPED-OFF BEFORE REACHING DU NOON. OP.8246008. (2) JUBASE BONILE B ID NO 6801018592084. (3) DISTRICT: CAPE TOWN. POSTAL ADDRESS: 26 RHANISI AVENUE, JOE SLOVO, CAPE TOWN, 7441. (4) NEW APPLICATION. (5) 1 X 15 PASSENGERS. (6) THE CONVEYANCE OF TAXI PASSENGERS. (7) AUTHORITY: 119 DU NOON - TABLE VIEW - MELKBOSSTRAND _____ FROM TAXI RANK DU NOON, LEFT INTO POTSDAM ROAD, RIGHT INTO BLAAUWBERG ROAD THEN RIGHT INTO MARINE DRIVE WHICH BECOMES OTTO DU PLESSIS DRIVE, TILL 6TH AVENUE, MELKBOSSTRAND AND RETURN ALONG THE SAME ROUTE. 120 DU NOON - TABLE VIEW - MELKBOSSTRAND _____ FROM TAXI RANK DU NOON, LEFT INTO POTSDAM ROAD, RIGHT INTO BLAAUWBERG ROAD, THEN RIGHT INTO MARINE DRIVE, WHICH BECOMES OTTO DU PLESSIS DRIVE TILL 6TH AVENUE, MELKBOSSTRAND, THEN PROCEED ALONG OTTO DU PLESSIS DRIVE, TILL R27 WEST COAST ROAD, PROCEED OVER R27 WEST COAST ROAD, TILL N7 INTERSECTION THEN TURN RIGHT INTO N7, THEN RIGHT INTO POTSDAM ROAD TO DU NOON RANK. 122 DU NOON - JOE SLOVO PARK _____ FROM DU NOON TAXI RANK, LEFT INTO POTSDAM ROAD WHICH BECOMES KOEBERG ROAD, LEFT INTO RACECOURSE ROAD, THEN RIGHT INTO OMURAMBA ROAD THEN RIGHT INTO FREEDOM WAY, AND LEFT INTO KOEBERG ROAD TILL CENTRE POINT, MILNERTON AND RETURN ALONG THE SAME ROUTE. 121 DU NOON - MONTAGUE GARDENS _____ FROM DU NOON TAXI RANK, LEFT INTO POTSDAM ROAD, WHICH BECOMES KOEBERG ROAD, THEN LEFT INTO MONTAGUE DRIVE, MONTAGUE GARDENS AND RETURN ALONG THE SAME ROUTE. F27 DU NOON - FRANKDALE _____ FROM TAXI RANK IN DU NOON, LEFT INTO POTSDAM ROAD, LEFT INTO N7, ALONG THE N7, LEFT INTO FRANKDALE AND RETURN ALONG THE SAME ROUTE. SUBJECT TO THE CONDITION THAT ON THE FORWARD JOURNEY, ONCE THE VEHICLE HAS LEFT DU NOON NO FURTHER PASSENGERS WILL BE PICKED UP AND ON THE RETURN JOURNEY NO PASSENGERS TO BE DROPPED OFF BEFORE REACHING DU NOON. F26 DU NOON - MAITLAND RAILWAY STATION MAITLAND _____ FROM TAXI RANK IN DU NOON, LEFT INTO POTSDAM ROAD, WHICH BECOMES KOEBERG ROAD, ALONG KOEBERG ROAD, LEFT INTO CORONATION ROAD, RIGHT INTO STATION ROAD TO MAITLAND RAILWAY STATION, MAITLAND AND RETURN ALONG THE SAME ROUTE SUBJECT TO THE CONDITION THAT ON THE FORWARD JOURNEY ONCE THE VEHICLE HAS LEFT DU NOON NO FURTHER PASSENGERS WILL BE PICKED UP AND ON THE RETURN JOURNEY NO PASSENGERS TO BE DROPPED OFF BEFORE REACHING DU NOON. F25 DU NOON - BOTHASIG _____

FROM TAXI RANK IN DU NOON, LEFT INTO POSTDAM ROAD, INTO KOEBERG ROAD LEFT INTO MONTAGUE DRIVE, LEFT INTO BOSMANSDAM ROAD, LEFT INTO VRYBURGER ROAD ΤO BOTHASIG SHOPPING CENTRE BOTHASIG AND RETURN ALONG THE SAME SUBJECT TO THE CONDITION THAT ON THE FORWARD JOURNEY ONE THE VEHICLE HAS LEFT DU NOON NO FURTHER PASSENGERS WILL BE PICKED-UP AND ON THE RETURN JOURNEY NO PASSENGERS TO BE DROPPED-OFF BEFORE REACHING DU NOON. M65 DU NOON - BELLVILLE _____ FROM DU NOON TAXI RANK IN POTSDAM INTO PLATTEKLOOF INTO MCINTYRE, FRANS CONRADIE INTO DURBAN ROAD TO TAXI RANK BELLVILLE AND RETURN. J63 DU NOON - PARKLANDS _____ FROM DU NOON TAXI RANK INTO POTSDAM RIGHT INTO BLAAUWBERG ROAD, THEN RIGHT INTO GIE ROAD, LEFT INTO PARKLANDS MAIN ROAD UNTIL SHOPPING CENTRE, LEFT INTO LINK ROAD CROSS R27, WEST COAST ROAD, INTO PORTERFIELD ROAD, RIGHT INTO WILLOW ROAD, RIGHT INTO WINCHESTER ROAD, LEFT INTO SANDOWN ROAD TILL LAST CIRCLE AND RETURN ALONG THE SAME ROUTE TO DU NOON. J62 DU NOON - SUMMER GREENS _____ FROM DU NOON TAXI RANK INTO POTSDAM ROAD, INTO KOEBERG ROAD, LEFT INTO RACECOURSE ROAD, RIGHT INTO OMURAMBA, LEFT INTO FREEDOM, RIGHT INTO MONTAGUE DRIVE, THEN LEFT INTO SUMMER GREENS DRIVE TILL SEVEN ELEVEN SHOPPING CENTRE AND RETURN ALONG THE SAME ROUTE. M67 DU NOON - UMTATA _____ FROM DU NOON VIA N1 PASS LAINGSBURG, GRAAFF REINET, CRADOCK, QUEENSTOWN ΤO UMTATA AND RETURN ALONG THE SAME ROUTE. M68 DU NOON - PORT ELIZABETH _____ FROM DU NOON VIA N2, CALEDON, RIVIERSONDEREND, SWELLENDAM, MOSSEL BAY, GEORGE, KNYSNA, PLETTENBERG BAY TO PORT ELIZABETH AND RETURN ALONG THE SAME ROUTE. M69 DU NOON - KING WILLIAMS TOWN FROM DU NOON VIA N1, LAINGSBURG, BEAUFORT WEST, COOKHOUSE, BEDFORD, ADELAIDE TO KING WILLIAMS TOWN AND RETURN ALONG THE SAME ROUTE. M70 DU NOON - UGIE _____ FROM DU NOON VIA N1, LAINGSBURG, BEAUFORT WEST, RICHMOND, MIDDELBURG, STEYNSBURG, DORDRECHT, INDWE, ELLIOT, UGIE AND RETURN ALONG THE SAME ROUTE. ROUTES ARE SUBJECT TO THE FOLLOWING CONDITIONS: NO MORE THAN 20 DU NOON VEHICLES WOULD BE ALLOWED TO RANK AT THE STATION DECK. (H) ONLY COMMUTERS RESIDING IN THE DU NOON AREAS SHOULD BE LOADED FROM THE STATION DECK AND NOT FOR AREAS SUCH AS TABLE VIEW, MILNERTON, SUMMER GREENS. OP.8246106. (2) SMIT C R CR ID NO 7008055134080. (3) DISTRICT: KUILSRIVIER. POSTAL ADDRESS: 50 SAUVIGNON STREET, NORMANDI ESTATE, BRACKENFELL, 7560. (4) NEW APPLICATION. (5) 1 X 22 PASSENGERS. (6) THE CONVEYANCE OF OTHER. (7) AUTHORITY: CHARTER SERVICE _____

FROM PICK UP POINTS FROM PLACE OF BUSINESS SITUATED AT 50 SAUVIGNON STREET. BRACKENFELL WITHIN A RADIUS OF 50 KM TO VARIOUS DESTINATIONS WITHIN THE R.S.A AND RETURN ALONG THE SAME ROUTE. TOURIST SERVICE _____ FROM PICK UP POINTS FROM PLACE OF BUSINESS SITUATED AT 50 SAUVIGNON STREET, BRACKENFELL WITHIN A RADIUS OF 50 KM TO VARIOUS DESTINATIONS WITHIN THE RSA AND RETURN ALONG THE SAME ROUTE. SCHEDULED BUS SERVICE _____ FROM BELLVILLE - SPRINGBOK DEPART FROM STARLIGHT DINER, TURN LEFT IN MISPEL RD AND PROCEED TO TRAFFIC LIGHTS AT DURBAN RD. TURN RIGHT UNTO DURBAN RD AND PROCEED ALONG DURBAN RD UNTILL TURNING RIGHT UNTO THE N1 HIGHWAY. PROCEED WITH N1 UNTILL N7 TURNOFF IS REACH KEEP LEFT AND TAKE N7 EXIT AND KEEP RIGHT, TAKE LEFT EXIT UNDERNEATH N7 BRIDGE OVER N1. PROCEED WITH N7 TO MALMESBURY KEEP LEFT AND TAKE R315 EXIT, TURN LEFT INTO DARLING STREET PROCEED UNTILL DARLINGST BECOMES BOKOMO RD. TURN LEFT INTO VOORTREKKER RD AND STOP AT ENGEN 1STOP ON LEFTHAND SIDE. DEPART FROM ENGEN, TURN LEFT INTO VOORTREKKER RD AND PROCEED WITH VOORTREKKER ROAD INTO THE R46, TAKE THE N7 EXIT AND PROCEED ON THE N7. TURN LEFT OFF THE N7 UNTO THE R311, DRIVE ALONG GRAAN ST AND PROCEED WITH LANG RD TO TRAFFIC LIGHTS AND TURN RIGHT INTO MAIN RD, DRIVE ALONG MAIN ST AND STOP AT SWARTLAND MOTORS. DEPART FROM SWARTLAND MOTORS AND TURN LEFT INTO MAIN ST, PROCEED WITH MAIN ST WHICH BECOMES PIKETBERG RD AND PROCEED FURTHER UNTILL ONRAMP BACK UNTO N7. TURN LEFT UNTO N7 AND PROCEED TO ROUND ABOUT AT PIKETBERG, EXIT TO THE RIGHT OF ROUND ABOUT UNTO KERK ST AND TURN LEFT INTO TOTAL LA BOUTIQUE FOR STOP. DEPART FROM TOTAL AND TURN RIGHT TNTO KERK ST PROCEED TILL ROUNDABOUT ENTER AND EXIT TO THE RIGHT ON THE N7 DIRECTION CITRUSDAL. TURN RIGHT OFF THE N7 UNTO THE R303 TOWARDS CITRUSDAL STOP AT CITRUSDAL TOYOTA ON RIGHTHAND SIDE. DEPART FROM CITRUSDAL TOYOTA ALONG R303 TOWARDS N7. TURN RIGHT UNTO N7 AND PROCEED TO CLAINWILLIAM. TURN RIGHT UNTO THE R364 AND TURN RIGHT TOWARDS CLAINWILLIAM AT T-JUNCTION, PROCEED WITH R364 TOWARD CLAINWILLIAM WHICH BECOMES GRAAFWATER RD, TURN LEFT AT PROTEA KAFEE AND STOP. DEPART FROM PROTEA KAFEE, TURN RIGHT UNTO GRAAFWATER RD AND PROCEED WITH R364 TOWARDS N7. AT N7 INTERSECTION TURN RIGHT UNTO N7 AND PROCEED TOWARDS TRAWAL. STOP AT TRAWAL PRIMARY SCHOOL, DEPART FROM TRAWAL PRIMARY SCHOOL AND TURN RIGHT UNTO N7 TOWARDS KLAWER, AT KLAWER TURN LEFT UNTO KERK ST AND FOLLOW ROAD UNTIL AGRIMARK ON LEFTHAND SIDE AND STOP. DEPART FROM AGRIMARK KLAWER AND TURN LEFT INTO KERK ST, WHICH IS THE R363 TOWARDS VREDENDAL, DRIVE ALONG R363 IN VREDENDAL. DRIVE ALONG R363 (KERK ST) AND STOP OPPOSITE BRAND FORD AUTO. DEPART FROM OPPOSITE BRAND FORD AUTO AND CONTINUE WITH KERK ST UNTILL TRAFFIC LIGHT AT

CROSS ROADS, TURN RIGHT INTO THE R27 AND FOLLOW UNTIL VANRYNSDORP. STOP AТ MERCEDES CALTEX GARAGE. DEPART FROM MERCEDES CALTEX GARAGE AND TURN RIGHT UNTO THE R27 AND RIGHT AGAIN FOR N7 ONRAMP.AT T-JUNCTION TURN RIGHT AND FOLLOW ROAD TO NUWERUS, TURN LEFT AT THE R363 INTO NUWERUS, STOP IN NUWERUS. DEPART FROM NUWERUS ON THE R363 AND TURN LEFT AT N7 INTERSECTION, FOLLOW N7 UNTIL BITTERFONTEIN AND TURN OF N7 AND STOP AT POLICE STATION ΤN BITTERFONTEIN. DEPART FROM POLICE STATION IN BITTERFONTEIN AND TURN LEFT UNTO N7 FOLLOW N7 TO GARIES. TURN OFF N7 AND TAKE GROENRIVIER TURNOFF TO THE LEFT, DRIVE ALONG MAIN RD AND STOP AT ENGEN FEUL STATION GARIES. DEPART FROM ENGEN FEUL STATION AND TURN LEFT UNTO MAIN RD, PROCEED WITH MAIN RD UNTIL INTERSECTION WITH N7, TURN LEFT. PROCEED WITH N7 TO KAMIESKROON, AT KAMIESKROON TURN RIGHT AT KAMIESKROON TURNOFF AND STOP AT POLICE STATION, DEPART FROM POLICE STATION AND TURN RIGHT AT N7 INTERSECTION UNTO N7. PROCEED WITH N7 TO SPRINGBOK. TAKE OFFRAMP OFF N7 AND TURN LEFT INTO KOKERBOOM RD, DRIVE ALONG KOKERBOOM RD TILL REACH VOORTREKKER ROAD. TURN LEFT AND DRIVE ALONG VOORTREKKER RD AND STOP OPPOSITE POLICE STATION. DEPART FROM OPPOSITE POLICE STATION AND FOLLOW ROUTE BACK TO CAPE TOWN. OP.8247475. (2) MAGCAKANI SIPHO S ID NO 7506275657087. (3) DISTRICT: GEORGE. POSTAL ADDRESS: P.O. BOX 626, UMTATA CREST, MOSSELBAAI, 6500. (4) NEW APPLICATION. (5) 1 X 13 PASSENGERS. (6) THE CONVEYANCE OF OTHER. (7) AUTHORITY: STAFF SERVICES ------CONVEY OUBAAI SECURITY GAUARDS FROM THE FOLLOWING PICK UP POINT THEMBALETHU, ROSEWOOD, LEVILLA, BLANCO, CONVILLE, PARKDENE AND PACALTSDORP TO OUBAAI AT 05H00 AND TRANSPORTED THE GUARDS BACK FROM OUBAAI AT ABOUT 18H00 TO THEIR RESPECTIVE AREAS OP.8247624. (2) RAQA ZIWELE NELSON ZN ID NO 5604145789081. (3) DISTRICT: WYNBERG. POSTAL ADDRESS: 40036 BANINZI STREET, MAKHAZA, KHAYELITSHA, 7784 C/O CODETA - KHAYELITSHA CODETA KUWAIT RANK; SOLOMON, TSHUKU AVE; TRUST FUND OFFICE, SITE C; KHAYELITSHA, 7784. (4) ADDITIONAL AUTHORITY, PERMIT NO. 1805578/0 FROM RAQA ZIWELE NELSON ZN (15 X PASSENGERS, DISTRICT: WYNBERG). (5) 1 X 15 PASSENGERS. (6) THE CONVEYANCE OF TAXI PASSENGERS. (7) AUTHORITY: Permit No. 1805578/0 28 KHAYELITSHA - MELKBOSSTRAND - KILLARNEY _____ FROM TAXI RANK AT SITE C KHAYELITSHA, LEFT INTO LANSDOWNE ROAD TOWARDS MEW WAY, LEFT AT TRAFFIC SIGNALS AT MEW WAY, LEFT ONTO N2, PROCEED ALONG N2, TURNING INTO VANGUARD DRIVE, LEFT INTO BOSMANSDAM ROAD, RIGHT INTO KOEBERG ROAD, ALONG KOEBERG ROAD, LEFT INTO BLAAUWBERG ROAD, RIGHT INTO OTTO DU PLESSIS DRIVE, INTO BLAAUWBERG, BACK INTO OTTO DU PLESSIS DRIVE, ALONG OTTO DU PLESSIS THROUGH MELKBOSSTRAND, INTO WEST COAST ROAD, LEFT INTO PHILLADELPHIA TURN OFF, ALONG PHILLADELPHIA ROAD, RIGHT INTO N7, ALONG Ν7, RIGHT INTO POTSDAM ROAD TO KILLARNEY AND RETURN ALONG THE SAME ROUTE. G63 KHAYELITSHA - MAITLAND

FROM SITE C, TAXI RANK INTO SOLOMON TSHUKU AVENUE TURN LEFT TO LANSDOWNE ROAD TURN LEFT AT TRAFFIC LIGHTS INTO MEW WAY ROAD TURN INTO FREEWAY N2 PROCEED STRAIGHT TURN LEFT TO OVER THE BRIDGE TURN RIGHT TO N7 OVER THE BRIDGE TURN LEFT AND TURN TO GUNNERS CIRCLE TO VIKING ROAD RIGHT VOORTREKKER ROAD TO TURN RIGHT FERDALE STREET TO STATION MAITLAND AND RETURN. E79 KUWAIT - HARARE _____ FROM SITE C KUWAIT RANK LEFT INTO SOLOMON TSHUKU LEFT INTO MAPHONGWANA AVENUE RIGHT INTO LANSDOWNE ROAD VIA LUZUKO AND DRIFTSAND OLD FAURE ROAD BACK INTO LANSDOWNE ROAD RIGHT INTO SPINE ROAD LEFT INTO NTLAZANE ROAD RIGHT INTO STEVE BIKO ROAD LEFT INTO BUKWAYO ROAD RIGHT INTO NCUMO ROAD RIGHT INTO FUNZA STREET VIA KUYASA INTO WALTER SISULU ROAD VIA MAKAYA OSCAR MPETHA INTO TAMBO ROAD INTO BATANDWA NDONDO ROAD TO HARARA AND RETURN VIA THE SAME ROUTE. E80 KUWAIT - MAKAYA FROM SITE C KUWAIT RANK LEFT INTO SOLOMON TSHUKU LEFT INTO MAPHONGWANA AVENUE RIGHT INTO LANSDOWNE ROAD VIA LUZUKO AND DRIFTSAND OLD FAURE BACK INTO LANSDOWNE ROAD RIGHT INTO MEW WAY LEFT INTO PAMA ROAD RIGHT INTO KUYASA ROAD RIGHT INTO MAKABENI ROAD LEFT INTO SPINE ROAD INTO LWANDLE DRIVE INTO ALBERTINA SISULU INTO MONGEZI ROAD INTO LAWULO RIGHT INTO LANSDOWNE INTO TUT AVENUE RIGHT INTO LANSDOWNE ROAD LEFT INTO LINDELA ROAD TO MAKAZA AND RETURN VIA THE SAME ROUTE. E81 KUWAIT - MACASSAR _____ FROM SITE C KUWAIT RANK RIGHT INTO SOLOMON TSHUKU LEFT INTO LANSDOWNE ROAD RIGHT INTO MEW WAY LEFT INTO PAMA ROAD LEFT INTO BONGA DRIVE (M45) INTO SULANI DRIVE INTO NYATHI AVENUE INTO LANSDOWNE ROAD RIGHT INTO FUKUTHA ROAD INTO CEKETHA ROAD TO MACASSAR AND RETURN VIA THE SAME ROUTE. ADDITIONAL AUTHORITY _____ E81 KUWAIT - MACASSAR _____ FROM TAXI RANK IN SITE C KUWAIT, RIGHT INTO SOLOMON TSHUKU STREET, LEFT INTO LANSDOWNE ROAD, RIGHT INTO MEW WAY, LEFT INTO PAMA ROAD, LEFT INTO BONGA DRIVE (M45), INTO SULANI DRIVE, INTO NYATHI AVE, INTO LANSDOWNE ROAD. RIGHT INTO FUKUTHA ROAD, INTO CEKECHA ROAD TO MACASSAR AND RETURN ALONG THE SAME ROUTE. 115 KHAYELITSHA - GOODWOOD - MAITLAND - KILLARNEY _____ FROM TAXI RANK AT SITE C KHAYELITSHA, TURN LEFT INTO LANSDOWNE ROAD TOWARDS MEW WAY, LEFT AT TRAFFIC SIGNALS AT MEW WAY, LEFT ONTO N2, PROCEED ALONG N2, TURNING RIGHT INTO VANGUARD DRIVE OVER THE BRIDGE, PROCEED ALONG VANGUARD DRIVE, RIGHT INTO VIKING WAY, LEFT INTO SHOWGROUND AVENUE, LEFT INTO MAIL STREET, GOODWOOD (DROP-OFF) RETURN TO VIKING WAY, RIGHT INTO VANGUARD DRIVE, PROCEED ALONG VANGUARD DRIVE, TAKE OFF-RAMP ONTO VOORTREKKER ROAD, PROCEED ALONG VOORTREKKER ROAD (DROP-OFF) AT CREMATORIUM ROAD MUTUAL, PROCEED ALONG VOORTREKKER ROAD, LEFT INTO FERDALE ROAD TO MAITLAND STATION RETURN ALONG VOORTREKKER ROAD, TURN LEFT INTO VANGUARD DRIVE WHICH BECOMES N7, TAKE OFF-RAMP ONTO PLATTEKLOOF ROAD, PROCEED ALONG PLATTEKLOOF ROAD, TURN RIGHT INTO KOEBERG ROAD WHICH BECOMES POTSDAM ROAD TO TAXI RANK AT KILLARNEY AND RETURN ALONG THE SAME ROUTE. SUBJECT TO THE CONDITION THAT PASSENGERS MAY ONLY BE PICKED UP AT MAITLAND RANK ON RETURN JOURNEY AND NO PASSENGERS ARE PICKED UP ON FORWARD JOURNEY AFTER LEAVING KHAYELITSHA AND NO PASSENGERS ARE SET DOWN ON THE RETURN JOURNEY BEFORE REACHING KHAYELITSHA. E8 KHAYELITSHA - EAST LONDON _____ FROM TAXI RANK AT THE TREK GARAGE IN KHAYELITSHA, INTO LANSDOWNE ROAD, LEFT INTO MEW WAY, RIGHT ONTO N2, ALONG N2 TO PORT ELIZABETH, INTO R72, ALONG R72 TO TAXI RANK IN EAST LONDON AND RETURN ALONG THE SAME ROUTE. 536 KHAYELITSHA - UMTATA _____ FROM THE TREK GARAGE IN LANSDOWNE ROAD KHAYELITSHA, LEFT INTO MEW WAY, LEFT ONTO N2, LEFT ONTO R300, ONTO N1, ALONG N1 UNTIL BEAUFORT WEST, RIGHT INTO R61, ALONG R61 UNTIL UMTATA, R61 BECOMES MAIN ROAD UMTATA TO TAXI RANK IN MAIN ROAD UMTATA AND RETURN ALONG THE SAME ROUTE. L80 KHAYELITSHA - WILLOWVALE _____ FROM TAXI RANK AT THE TREK GARAGE IN LANSDOWNE ROAD KHAYELITSHA, LEFT INTO MEW WAY, LEFT ONTO R300, ONTO N1 ALONG N1 TO BEAUFORT WEST, INTO DONKIN STREET, RIGHT INTO VOORTREKKER STREET, INTO R61, ALONG R61 TO ABERDEEN, LEFT ONTO R57 TO GRAAFF REINET, THEN ALONG THE R61 TO QUEENSTOWN, COFIMVABA, TSOMO, NGQAMAKHWE, BUTTERWORTH, IDUTYWA STRAIGHT TO WILLOWVALE AND RETURN. 537 KHAYELITSHA - EAST LONDON _____ FROM THE TREK GARAGE IN LANSDOWNE ROAD KHAYELITSHA, LEFT INTO MEW WAY, LEFT ONTO N2, LEFT ONTO R300, ONTO N1, ALONG N1 UNTIL BEAUFORT WEST, RIGHT INTO R61, ALONG R61 TOWARDS GRAAFF REINETTE, TURN RIGHT TO PORT ELIZABETH, THROUGH JANSENVILLE, SOMERSET EAST, ADELAIDE, FORT BEAUFORT, MADALA, ALICE. KING WILLIAMS TOWN TO EAST LONDON AND RETURN ALONG THE SAME ROUTE. C38 KHAYELITSHA - QUEENSTOWN _____ FROM THE TAXI RANK AT THE TREK GARAGE IN LANSDOWNE ROAD KHAYELITSHA, LEFT INTO MEW WAY, LEFT ONTO R300, ONTO N1, ALONG N1 TO BEAUFORT WEST, INTO DONKIN STREET, RIGHT INTO VOORTREKKER STREET, INTO R61, ALONG R61 TO ABERDEEN, LEFT ONTO R57 TO GRAAFF REINET, THEN ALONG THE R61 TO OUEENSTOWN, RIGHT INTO ROBERTSON ROAD, RIGHT INTO CALDERWOOD STREET TO TAXI RANK IN CALDERWOOD STREET QUEENSTOWN AND RETURN ALONG THE SAME ROUTE. F55 KHAYELITSHA - KING WILLIAMSTOWN FROM TAXI RANK AT THE TREK GARAGE IN KHAYELITSHA, INTO LANSDOWNE ROAD, LEFT

INTO MEW WAY, RIGHT ONTO N2, ALONG N2 TO KING WILLIAMSTOWN AND RETURN ALONG THE SAME ROUTE. L79 KHAYELITSHA - LADY FRERE _____ FROM TAXI RANK AT THE TREK GARAGE IN LANSDOWNE ROAD KHAYELITSHA, LEFT TNTO MEW WAY, LEFT ONTO R300, ONTO N1 ALONG N1 TO BEAUFORT WEST INTO DONKIN STREET, RIGHT INTO VOORTREKKER STREET, INTO R61, ALONG R61 TO ABERDEEN, LEFT ONTO R57 TO GRAAF REINET, THEN ALONG THE R61 TO QUEENSTOWN, STRAIGHT TO LADY FRERE AND RETURN THE SAME ROUTE. E9 KHAYELITSHA - EAST LONDON _____ FROM TAXI RANK AT THE TREK GARAGE IN KHAYELITSHA, INTO LANSDOWNE ROAD, LEFT INTO MEW WAY, RIGHT ONTO N2, ALONG N2 TO KING WILLIAMSTOWN, ALONG N2 TO THE AMALINDA OFF-RAMP IN EAST LONDON, PROCEED ALONG THE OFF-RAMP TO THE STOP STREET, TURN RIGHT INTO VOORTREKKER ROAD AND PROCEED ALONG VOORTREKKER ROAD WHICH BECOMES AMALINDA MAIN ROAD TO THE FRERE HOSPITAL, TURN RIGHT INTO LENNOX ROAD AND PROCEED TO THE 4 WAY STOP AT THE ORIENTAL PLAZA, PROCEED ALONG MILNER ROAD TO THE STOP STREET, TURN RIGHT INTO ST. JOHN'S ROAD TO THE ROBOT, THEN TURN LEFT INTO NORT WEST EXPRESS WAY, PROCEED ALONG NORTH WEST EXPRESS WAY WHICH BECOMES BUFFALO STREET, TURN INTO EAST LONDON TAXI CITY RANK AND RETURN. E98 KHAYELITSHA - UMTATA _____ FROM THE TAXI RANK AT THE TREK GARAGE IN LANSDOWNE ROAD KHAYELITSHA, LEFT INTO MEW WAY, LEFT ONTO R300, ONTO N1, ALONG N1 TO BEAUFORT WEST, INTO DONKIN STREET, RIGHT INTO VOORTREKKER STREET, INTO R61, ALONG R61 TO ABERDEEN, LEFT ONTO R57 TO GRAAFF REINET, THEN ALONG THE R61 TO QUEENSTOWN, RIGHT INTO ROBERTSON ROAD, RIGHT INTO CALDERWOOD STREET TO TAXI RANK IN CALDERWOOD STREET QUEENSTOWN, INTO R61 TO TAXI RANK IN UMTATA AND RETURN ALONG THE SAME ROUTE. 060 KHAYELITSHA - MDANTSANE ------FROM KHAYELITSHA LEFT INTO MEW WAY, LEFT ONTO R300, RIGHT ONTO N1 ALONG Ν1 TO BEAUFORT WEST RIGHT ONTO R61 TO ABERDEEN, RIGHT ONTO R63 TO KEISKAMMAHOEK, PROCEED ALONG R352 TO TANDALA, LEFT ONTO N2 TO KING WILLIAMS TOWN, RIGHT INTO WELLINGTON STREET TO TAXI RANK IN KING WILLIAMS TOWN, MDANTSANE AND RETURN THE SAME ROUTE. 061 KHAYELITSHA - MDANTSANE _____ FROM KHAYELITSHA LEFT INTO MEW WAY, RIGHT ONTO N2, PAST SOMERSET WEST, GRABOUW, CALEDON, SWELLENDAM, RIVERSDALE, GEORGE, KNYSNA, HUMANSDORP, PORT ELIZABETH, GRAHAMSTOWN TO FISH RIVER NEAR PEDDIE AND RAY TO KING WILLIAMS TOWN MDANTSANE AND RETURN THE SAME ROUTE. E97 KHAYELITSHA - MDANTSANE _____ FROM TAXI RANK AT THE TREK GARAGE IN KHAYELITSHA, INTO LANSDOWNE ROAD, LEFT INTO MEW WAY, RIGHT ONTO N2, ALONG N2 TO PORT ELIZABETH, INTO R72, ALONG R72 TO TAXI RANK IN MDANTSANE AND RETURN ALONG THE SAME ROUTE SUBJECT TO

THE CONDITION THAT ON THE FORWARD JOURNEY NO PASSENGERS ARE PICKED -UP AFTER LEAVING KHAYELITSHA AND ON THE RETURN JOURNEY NO PASSENGERS ARE DROPPED-OFF BEFORE REACHING KHAYELITSHA. M51 KHAYELITSHA - MATATIELE _____ FROM TAXI RANK AT THE TREK GARAGE IN LANSDOWNE ROAD KHAYELITSHA, LEFT TNTO MEW-WAY, LEFT ONTO R300, ONTO N1 ALONG N1 TO BEAUFORT WEST, INTO DONKIN STREET, RIGHT INTO VOORTREKKER STREET, INTO R61 TO ABERDEEN, LEFT ONTO R57 TO GRAAF REINET, LEFT ONTO N10 TO MIDDELBURG, LEFT ONTO R58 TO STEYNSBURG, MOLTENO, DORDRECHT, ELLIOT, INDWE, MACLAER, MOUNT FLETCHER STRAIGHT TO MATATIELE AND RETURN THE SAME ROUTE. E20 KHAYELITSHA - TSOLO _____ FROM TAXI RANK AT THE TREK GARAGE KHAYELITSHA, INTO LANSDOWNE ROAD, LEFT INTO MEW WAY, LEFT ONTO N2, ALONG N2, LEFT ONTO R300 TOWARDS N1, ONTO N1, ALONG N1 TO RICHMOND, RIGHT ONTO R398, ALONG R398 TO MIDDELBURG, ONTO R56, ALONG R56 TO INDWE, RIGHT ONTO R396, ALONG R396 TO TAXI RANK AT TSOLO AND RETURN ALONG THE SAME ROUTE. F61 KHAYELITSHA - TELLE BRIDGE ------FROM TAXI RANK AT TREK GARAGE IN LANSDOWNE ROAD KHAYELITSHA, LEFT INTO MEW WAY, LEFT ONTO N2, ALONG N2 TO R300, ONTO R300 TO N1, ONTO N1 TO COLESBERG, RIGHT ONTO R58 TO LADY GREY, RIGHT ONTO R393 TO STERKSPRUIT ONTO PALMIET AΤ TELLE BRIDGE AND RETURN ALONG THE SAME ROUTE. KHAYELITSHA - EAST LONDON -------FROM KHAYELITSHA, LEFT ONTO R300, ONTO N1, ALONG N1, TO BEAUFORT WEST, RIGHT INTO R61 TOWARDS GRAAF REINET, PEASTON, THROUGH JANSENVILLE, SOMERSET, BISHO, MDANTSANE, EAST LONDON AND RETURN THE SAME ROUTE. KHAYELITSHA - JOHNANNESBURG _____ FROM KHAYELITSHA INTO MEW WAY, RIGHT INTO N2 LEFT TO R300 ONTO N1 ALONG Ν1 TO LAINGSBURG, BEAUFORT WEST STRAIGHT INTO N1, THREE SISTER, TURN LEFT N12 VICTORIA WEST BRITSTOWN, HOPE TOWN, BLOEMHOF, KIMBERLEY, WARRENTON, HOPSTAD, VENTERSDORP, POTCHEFSTROOM, JOHANNESBURG AND RETURN. OP.8247629. (2) ZENZILE SIPHO MICHAEL SM ID NO 7203245747087. (3) DISTRICT: WYNBERG. POSTAL ADDRESS: 43278, MAKHASA, KHAYELITSHA, 7784 C/O CODETA - KHAYELITSHA CODETA KUWAIT RANK; SOLOMON, TSHUKU AVE; TRUST FUND OFFICE, SITE C; KHAYELITSHA, 7784. (4) ADDITIONAL AUTHORITY, PERMIT NO. 1805576/0 FROM ZENZILE SIPHO MICHAEL SM (22 X PASSENGERS, DISTRICT: WYNBERG). (5) 1 X 22 PASSENGERS. (6) THE CONVEYANCE OF TAXI PASSENGERS. (7) AUTHORITY: Permit No. 1805576/0 28 KHAYELITSHA - MELKBOSSTRAND - KILLARNEY _____ FROM TAXI RANK AT SITE C KHAYELITSHA, LEFT INTO LANSDOWNE ROAD TOWARDS MEW WAY, LEFT AT TRAFFIC SIGNALS AT MEW WAY, LEFT ONTO N2, PROCEED ALONG N2,

TURNING INTO VANGUARD DRIVE, LEFT INTO BOSMANSDAM ROAD, RIGHT INTO KOEBERG ROAD, ALONG KOEBERG ROAD, LEFT INTO BLAAUWBERG ROAD, RIGHT INTO OTTO DU PLESSIS DRIVE, INTO BLAAUWBERG, BACK INTO OTTO DU PLESSIS DRIVE, ALONG OTTO DU PLESSIS THROUGH MELKBOSSTRAND, INTO WEST COAST ROAD, LEFT INTO PHILLADELPHIA TURN OFF, ALONG PHILLADELPHIA ROAD, RIGHT INTO N7, ALONG Ν7, RIGHT INTO POTSDAM ROAD TO KILLARNEY AND RETURN ALONG THE SAME ROUTE. E79 KUWAIT - HARARE _____ FROM SITE C KUWAIT RANK LEFT INTO SOLOMON TSHUKU LEFT INTO MAPHONGWANA AVENUE RIGHT INTO LANSDOWNE ROAD VIA LUZUKO AND DRIFTSAND OLD FAURE ROAD BACK INTO LANSDOWNE ROAD RIGHT INTO SPINE ROAD LEFT INTO NTLAZANE ROAD RIGHT INTO STEVE BIKO ROAD LEFT INTO BUKWAYO ROAD RIGHT INTO NCUMO ROAD RIGHT INTO FUNZA STREET VIA KUYASA INTO WALTER SISULU ROAD VIA MAKAYA OSCAR MPETHA INTO TAMBO ROAD INTO BATANDWA NDONDO ROAD TO HARARA AND RETURN VIA THE SAME ROUTE. E80 KUWAIT - MAKAYA _____ FROM SITE C KUWAIT RANK LEFT INTO SOLOMON TSHUKU LEFT INTO MAPHONGWANA AVENUE RIGHT INTO LANSDOWNE ROAD VIA LUZUKO AND DRIFTSAND OLD FAURE BACK INTO LANSDOWNE ROAD RIGHT INTO MEW WAY LEFT INTO PAMA ROAD RIGHT INTO KUYASA ROAD RIGHT INTO MAKABENI ROAD LEFT INTO SPINE ROAD INTO LWANDLE DRIVE INTO ALBERTINA SISULU INTO MONGEZI ROAD INTO LAWULO RIGHT INTO LANSDOWNE INTO TUT AVENUE RIGHT INTO LANSDOWNE ROAD LEFT INTO LINDELA ROAD TO MAKAZA AND RETURN VIA THE SAME ROUTE. E81 KUWAIT - MACASSAR ------FROM SITE C KUWAIT RANK RIGHT INTO SOLOMON TSHUKU LEFT INTO LANSDOWNE ROAD RIGHT INTO MEW WAY LEFT INTO PAMA ROAD LEFT INTO BONGA DRIVE (M45) INTO SULANI DRIVE INTO NYATHI AVENUE INTO LANSDOWNE ROAD RIGHT INTO FUKUTHA ROAD INTO CEKETHA ROAD TO MACASSAR AND RETURN VIA THE SAME ROUTE. ADDITIONAL AUTHORITY _____ L80 KHAYELITSHA - WILLOWVALE ------FROM TAXI RANK AT THE TREK GARAGE IN LANSDOWNE ROAD KHAYELITSHA, LEFT TNTO MEW WAY, LEFT ONTO R300, ONTO N1 ALONG N1 TO BEAUFORT WEST, INTO DONKIN STREET, RIGHT INTO VOORTREKKER STREET, INTO R61, ALONG R61 TO ABERDEEN, LEFT ONTO R57 TO GRAAFF REINET, THEN ALONG THE R61 TO QUEENSTOWN, COFIMVABA, TSOMO, NGQAMAKHWE, BUTTERWORTH, IDUTYWA STRAIGHT TO WILLOWVALE AND RETURN. 537 KHAYELITSHA - EAST LONDON FROM THE TREK GARAGE IN LANSDOWNE ROAD KHAYELITSHA, LEFT INTO MEW WAY, LEFT ONTO N2, LEFT ONTO R300, ONTO N1, ALONG N1 UNTIL BEAUFORT WEST, RIGHT INTO R61, ALONG R61 TOWARDS GRAAFF REINETTE, TURN RIGHT TO PORT ELIZABETH, THROUGH JANSENVILLE, SOMERSET EAST, ADELAIDE, FORT BEAUFORT, MADALA, ALICE,

KING WILLIAMS TOWN TO EAST LONDON AND RETURN ALONG THE SAME ROUTE. C38 KHAYELITSHA - QUEENSTOWN ------FROM THE TAXI RANK AT THE TREK GARAGE IN LANSDOWNE ROAD KHAYELITSHA, LEFT INTO MEW WAY, LEFT ONTO R300, ONTO N1, ALONG N1 TO BEAUFORT WEST, INTO DONKIN STREET, RIGHT INTO VOORTREKKER STREET, INTO R61, ALONG R61 TO ABERDEEN, LEFT ONTO R57 TO GRAAFF REINET, THEN ALONG THE R61 TO QUEENSTOWN, RIGHT INTO ROBERTSON ROAD, RIGHT INTO CALDERWOOD STREET TO TAXI RANK IN CALDERWOOD STREET QUEENSTOWN AND RETURN ALONG THE SAME ROUTE. F55 KHAYELITSHA - KING WILLIAMSTOWN -----FROM TAXI RANK AT THE TREK GARAGE IN KHAYELITSHA, INTO LANSDOWNE ROAD, LEFT INTO MEW WAY, RIGHT ONTO N2, ALONG N2 TO KING WILLIAMSTOWN AND RETURN ALONG THE SAME ROUTE. L79 KHAYELITSHA - LADY FRERE FROM TAXI RANK AT THE TREK GARAGE IN LANSDOWNE ROAD KHAYELITSHA, LEFT INTO MEW WAY, LEFT ONTO R300, ONTO N1 ALONG N1 TO BEAUFORT WEST INTO DONKIN STREET, RIGHT INTO VOORTREKKER STREET, INTO R61, ALONG R61 TO ABERDEEN, LEFT ONTO R57 TO GRAAF REINET, THEN ALONG THE R61 TO QUEENSTOWN, STRAIGHT TO LADY FRERE AND RETURN THE SAME ROUTE. E9 KHAYELITSHA - EAST LONDON _____ FROM TAXI RANK AT THE TREK GARAGE IN KHAYELITSHA, INTO LANSDOWNE ROAD, LEFT INTO MEW WAY, RIGHT ONTO N2, ALONG N2 TO KING WILLIAMSTOWN, ALONG N2 TO THE AMALINDA OFF-RAMP IN EAST LONDON, PROCEED ALONG THE OFF-RAMP TO THE STOP STREET, TURN RIGHT INTO VOORTREKKER ROAD AND PROCEED ALONG VOORTREKKER ROAD WHICH BECOMES AMALINDA MAIN ROAD TO THE FRERE HOSPITAL, TURN RIGHT INTO LENNOX ROAD AND PROCEED TO THE 4 WAY STOP AT THE ORIENTAL PLAZA, PROCEED ALONG MILNER ROAD TO THE STOP STREET, TURN RIGHT INTO ST. JOHN'S ROAD TO THE ROBOT, THEN TURN LEFT INTO NORT WEST EXPRESS WAY, PROCEED ALONG NORTH WEST EXPRESS WAY WHICH BECOMES BUFFALO STREET, TURN INTO EAST LONDON TAXI CITY RANK AND RETURN. E98 KHAYELITSHA - UMTATA _____ FROM THE TAXI RANK AT THE TREK GARAGE IN LANSDOWNE ROAD KHAYELITSHA, LEFT INTO MEW WAY, LEFT ONTO R300, ONTO N1, ALONG N1 TO BEAUFORT WEST, INTO DONKIN STREET, RIGHT INTO VOORTREKKER STREET, INTO R61, ALONG R61 TO ABERDEEN, LEFT ONTO R57 TO GRAAFF REINET, THEN ALONG THE R61 TO QUEENSTOWN, RIGHT INTO ROBERTSON ROAD, RIGHT INTO CALDERWOOD STREET TO TAXI RANK IN CALDERWOOD STREET QUEENSTOWN, INTO R61 TO TAXI RANK IN UMTATA AND RETURN ALONG THE SAME ROUTE. 060 KHAYELITSHA - MDANTSANE _____ FROM KHAYELITSHA LEFT INTO MEW WAY, LEFT ONTO R300, RIGHT ONTO N1 ALONG Ν1 TO BEAUFORT WEST RIGHT ONTO R61 TO ABERDEEN, RIGHT ONTO R63 TO KEISKAMMAHOEK, PROCEED ALONG R352 TO TANDALA, LEFT ONTO N2 TO KING WILLIAMS TOWN, RIGHT INTO WELLINGTON STREET TO TAXI RANK IN KING WILLIAMS TOWN,

MDANTSANE AND RETURN THE SAME ROUTE. 061 KHAYELITSHA - MDANTSANE ------FROM KHAYELITSHA LEFT INTO MEW WAY, RIGHT ONTO N2, PAST SOMERSET WEST, GRABOUW, CALEDON, SWELLENDAM, RIVERSDALE, GEORGE, KNYSNA, HUMANSDORP, PORT ELIZABETH, GRAHAMSTOWN TO FISH RIVER NEAR PEDDIE AND RAY TO KING WILLIAMS TOWN MDANTSANE AND RETURN THE SAME ROUTE. E97 KHAYELITSHA - MDANTSANE _____ FROM TAXI RANK AT THE TREK GARAGE IN KHAYELITSHA, INTO LANSDOWNE ROAD, LEFT INTO MEW WAY, RIGHT ONTO N2, ALONG N2 TO PORT ELIZABETH, INTO R72, ALONG R72 TO TAXI RANK IN MDANTSANE AND RETURN ALONG THE SAME ROUTE SUBJECT TO THE CONDITION THAT ON THE FORWARD JOURNEY NO PASSENGERS ARE PICKED -UP AFTER LEAVING KHAYELITSHA AND ON THE RETURN JOURNEY NO PASSENGERS ARE DROPPED-OFF BEFORE REACHING KHAYELITSHA. M51 KHAYELITSHA - MATATIELE FROM TAXI RANK AT THE TREK GARAGE IN LANSDOWNE ROAD KHAYELITSHA, LEFT INTO MEW-WAY, LEFT ONTO R300, ONTO N1 ALONG N1 TO BEAUFORT WEST, INTO DONKIN STREET, RIGHT INTO VOORTREKKER STREET, INTO R61 TO ABERDEEN, LEFT ONTO R57 TO GRAAF REINET, LEFT ONTO N10 TO MIDDELBURG, LEFT ONTO R58 TO STEYNSBURG, MOLTENO, DORDRECHT, ELLIOT, INDWE, MACLAER, MOUNT FLETCHER STRAIGHT TO MATATIELE AND RETURN THE SAME ROUTE. E20 KHAYELITSHA - TSOLO FROM TAXI RANK AT THE TREK GARAGE KHAYELITSHA, INTO LANSDOWNE ROAD, LEFT INTO MEW WAY, LEFT ONTO N2, ALONG N2, LEFT ONTO R300 TOWARDS N1, ONTO N1, ALONG N1 TO RICHMOND, RIGHT ONTO R398, ALONG R398 TO MIDDELBURG, ONTO R56, ALONG R56 TO INDWE, RIGHT ONTO R396, ALONG R396 TO TAXI RANK AT TSOLO AND RETURN ALONG THE SAME ROUTE. F61 KHAYELITSHA - TELLE BRIDGE _____ FROM TAXI RANK AT TREK GARAGE IN LANSDOWNE ROAD KHAYELITSHA, LEFT INTO MEW WAY, LEFT ONTO N2, ALONG N2 TO R300, ONTO R300 TO N1, ONTO N1 TO COLESBERG, RIGHT ONTO R58 TO LADY GREY, RIGHT ONTO R393 TO STERKSPRUIT ONTO PALMIET AΤ TELLE BRIDGE AND RETURN ALONG THE SAME ROUTE. KHAYELITSHA - EAST LONDON _____ FROM KHAYELITSHA, LEFT ONTO R300, ONTO N1, ALONG N1, TO BEAUFORT WEST, RIGHT INTO R61 TOWARDS GRAAF REINET, PEASTON, THROUGH JANSENVILLE, SOMERSET, BISHO, MDANTSANE, EAST LONDON AND RETURN THE SAME ROUTE. KHAYELITSHA - JOHNANNESBURG _____ FROM KHAYELITSHA INTO MEW WAY, RIGHT INTO N2 LEFT TO R300 ONTO N1 ALONG Ν1 TO LAINGSBURG, BEAUFORT WEST STRAIGHT INTO N1, THREE SISTER, TURN LEFT N12 VICTORIA WEST BRITSTOWN, HOPE TOWN, BLOEMHOF, KIMBERLEY, WARRENTON, HOPSTAD, VENTERSDORP, POTCHEFSTROOM, JOHANNESBURG AND RETURN.

OP.8247644. (2) RAQA ZIWELE NELSON ZN ID NO 5604145789081. (3) DISTRICT: WYNBERG. POSTAL ADDRESS: 40036 BANINZI STREET, MAKHAZA, KHAYELITSHA, 7784 C/O CODETA - KHAYELITSHA CODETA KUWAIT RANK; SOLOMON, TSHUKU AVE; TRUST FUND OFFICE, SITE C; KHAYELITSHA, 7784. (4) ADDITIONAL AUTHORITY, PERMIT NO. 1805577/0 FROM RAQA ZIWELE NELSON ZN (15 X PASSENGERS, DISTRICT: WYNBERG). (5) 1 X 15 PASSENGERS. (6) THE CONVEYANCE OF TAXI PASSENGERS. (7) AUTHORITY: Permit No. 1805577/0 28 KHAYELITSHA - MELKBOSSTRAND - KILLARNEY _____ FROM TAXI RANK AT SITE C KHAYELITSHA, LEFT INTO LANSDOWNE ROAD TOWARDS MEW WAY, LEFT AT TRAFFIC SIGNALS AT MEW WAY, LEFT ONTO N2, PROCEED ALONG N2, TURNING INTO VANGUARD DRIVE, LEFT INTO BOSMANSDAM ROAD, RIGHT INTO KOEBERG ROAD, ALONG KOEBERG ROAD, LEFT INTO BLAAUWBERG ROAD, RIGHT INTO OTTO DU PLESSIS DRIVE, INTO BLAAUWBERG, BACK INTO OTTO DU PLESSIS DRIVE, ALONG OTTO DU PLESSIS THROUGH MELKBOSSTRAND, INTO WEST COAST ROAD, LEFT INTO PHILLADELPHIA TURN OFF, ALONG PHILLADELPHIA ROAD, RIGHT INTO N7, ALONG Ν7, RIGHT INTO POTSDAM ROAD TO KILLARNEY AND RETURN ALONG THE SAME ROUTE. G78 KHAYELITSHA - MAITLAND _____ FROM SITE C, TAXI RANK INTO SOLOMON TSHUKU AVENUE TURN LEFT TO LANSDOWNE ROAD TURN LEFT AT TRAFFIC LIGHTS INTO MEW WAY ROAD TURN INTO FREEWAY N2 PROCEED STRAIGHT TURN LEFT TO OVER THE BRIDGE TURN RIGHT TO N7 TURN RIGHT AND TURN TO GUNNERS CIRCLE AND RIGHT TRAFFIC LIGHTS PASS VIKING ROAD TO SIPRES STREET AND TURN LEFT AT FICUS STREET AND TURN RIGHT TO PLENE AVENUE STRAIGHT TO CONRADIE OVER THE BRIDGE TO TURN LEFT AND RIGHT TO JAN SMITH ROAD TO NDABENI CIRCLE AND TURN RIGHT VOORTREKKER ROAD AND RIGHT FERDALE ТО STATION MAITLAND AND DROP-OFF ONLY. 115 KHAYELITSHA - GOODWOOD - MAITLAND - KILLARNEY _____ FROM TAXI RANK AT SITE C KHAYELITSHA, TURN LEFT INTO LANSDOWNE ROAD TOWARDS MEW WAY, LEFT AT TRAFFIC SIGNALS AT MEW WAY, LEFT ONTO N2, PROCEED ALONG N2, TURNING RIGHT INTO VANGUARD DRIVE OVER THE BRIDGE, PROCEED ALONG VANGUARD DRIVE, RIGHT INTO VIKING WAY, LEFT INTO SHOWGROUND AVENUE, LEFT INTO MAIL STREET, GOODWOOD (DROP-OFF) RETURN TO VIKING WAY, RIGHT INTO VANGUARD DRIVE, PROCEED ALONG VANGUARD DRIVE, TAKE OFF-RAMP ONTO VOORTREKKER ROAD, PROCEED ALONG VOORTREKKER ROAD (DROP-OFF) AT CREMATORIUM ROAD MUTUAL, PROCEED ALONG VOORTREKKER ROAD, LEFT INTO FERDALE ROAD TO MAITLAND STATION RETURN ALONG VOORTREKKER ROAD, TURN LEFT INTO VANGUARD DRIVE WHICH BECOMES N7, TAKE OFF-RAMP ONTO PLATTEKLOOF ROAD, PROCEED ALONG PLATTEKLOOF ROAD, TURN RIGHT INTO KOEBERG ROAD WHICH BECOMES POTSDAM ROAD TO TAXI RANK AT KILLARNEY AND RETURN ALONG THE SAME ROUTE. SUBJECT TO THE CONDITION THAT PASSENGERS MAY ONLY BE PICKED UP AT MAITLAND RANK ON RETURN JOURNEY AND NO PASSENGERS ARE PICKED UP ON FORWARD JOURNEY AFTER LEAVING KHAYELITSHA AND NO PASSENGERS ARE SET DOWN ON THE RETURN JOURNEY BEFORE REACHING KHAYELITSHA. ADDITIONAL AUTHORITY

_____ L80 KHAYELITSHA - WILLOWVALE _____ FROM TAXI RANK AT THE TREK GARAGE IN LANSDOWNE ROAD KHAYELITSHA, LEFT INTO MEW WAY, LEFT ONTO R300, ONTO N1 ALONG N1 TO BEAUFORT WEST, INTO DONKIN STREET, RIGHT INTO VOORTREKKER STREET, INTO R61, ALONG R61 TO ABERDEEN, LEFT ONTO R57 TO GRAAFF REINET, THEN ALONG THE R61 TO QUEENSTOWN, COFIMVABA, TSOMO, NGQAMAKHWE, BUTTERWORTH, IDUTYWA STRAIGHT TO WILLOWVALE AND RETURN. 537 KHAYELITSHA - EAST LONDON _____ FROM THE TREK GARAGE IN LANSDOWNE ROAD KHAYELITSHA, LEFT INTO MEW WAY, LEFT ONTO N2, LEFT ONTO R300, ONTO N1, ALONG N1 UNTIL BEAUFORT WEST, RIGHT TNTO R61, ALONG R61 TOWARDS GRAAFF REINETTE, TURN RIGHT TO PORT ELIZABETH, THROUGH JANSENVILLE, SOMERSET EAST, ADELAIDE, FORT BEAUFORT, MADALA, ALICE, KING WILLIAMS TOWN TO EAST LONDON AND RETURN ALONG THE SAME ROUTE. C38 KHAYELITSHA - QUEENSTOWN _____ FROM THE TAXI RANK AT THE TREK GARAGE IN LANSDOWNE ROAD KHAYELITSHA, LEFT INTO MEW WAY, LEFT ONTO R300, ONTO N1, ALONG N1 TO BEAUFORT WEST, INTO DONKIN STREET, RIGHT INTO VOORTREKKER STREET, INTO R61, ALONG R61 TO ABERDEEN, LEFT ONTO R57 TO GRAAFF REINET, THEN ALONG THE R61 TO QUEENSTOWN, RIGHT INTO ROBERTSON ROAD, RIGHT INTO CALDERWOOD STREET TO TAXI RANK IN CALDERWOOD STREET QUEENSTOWN AND RETURN ALONG THE SAME ROUTE. F55 KHAYELITSHA - KING WILLIAMSTOWN _____ FROM TAXI RANK AT THE TREK GARAGE IN KHAYELITSHA, INTO LANSDOWNE ROAD, LEFT INTO MEW WAY, RIGHT ONTO N2, ALONG N2 TO KING WILLIAMSTOWN AND RETURN ALONG THE SAME ROUTE. L79 KHAYELITSHA - LADY FRERE FROM TAXI RANK AT THE TREK GARAGE IN LANSDOWNE ROAD KHAYELITSHA, LEFT INTO MEW WAY, LEFT ONTO R300, ONTO N1 ALONG N1 TO BEAUFORT WEST INTO DONKIN STREET, RIGHT INTO VOORTREKKER STREET, INTO R61, ALONG R61 TO ABERDEEN, LEFT ONTO R57 TO GRAAF REINET, THEN ALONG THE R61 TO QUEENSTOWN, STRAIGHT TO LADY FRERE AND RETURN THE SAME ROUTE. E9 KHAYELITSHA - EAST LONDON _____ FROM TAXI RANK AT THE TREK GARAGE IN KHAYELITSHA, INTO LANSDOWNE ROAD, LEFT INTO MEW WAY, RIGHT ONTO N2, ALONG N2 TO KING WILLIAMSTOWN, ALONG N2 TO THE AMALINDA OFF-RAMP IN EAST LONDON, PROCEED ALONG THE OFF-RAMP TO THE STOP STREET, TURN RIGHT INTO VOORTREKKER ROAD AND PROCEED ALONG VOORTREKKER ROAD WHICH BECOMES AMALINDA MAIN ROAD TO THE FRERE HOSPITAL, TURN RIGHT INTO LENNOX ROAD AND PROCEED TO THE 4 WAY STOP AT THE ORIENTAL PLAZA, PROCEED ALONG MILNER ROAD TO THE STOP STREET, TURN RIGHT INTO ST. JOHN'S ROAD TO THE ROBOT, THEN TURN LEFT INTO NORT WEST EXPRESS WAY, PROCEED ALONG NORTH WEST EXPRESS WAY WHICH BECOMES BUFFALO STREET, TURN INTO EAST LONDON TAXI CITY RANK AND RETURN. E98 KHAYELITSHA - UMTATA _____ FROM THE TAXI RANK AT THE TREK GARAGE IN LANSDOWNE ROAD KHAYELITSHA, LEFT INTO MEW WAY, LEFT ONTO R300, ONTO N1, ALONG N1 TO BEAUFORT WEST, INTO DONKIN STREET, RIGHT INTO VOORTREKKER STREET, INTO R61, ALONG R61 TO ABERDEEN, LEFT ONTO R57 TO GRAAFF REINET, THEN ALONG THE R61 TO QUEENSTOWN, RIGHT INTO ROBERTSON ROAD, RIGHT INTO CALDERWOOD STREET TO TAXI RANK IN CALDERWOOD STREET QUEENSTOWN, INTO R61 TO TAXI RANK IN UMTATA AND RETURN ALONG THE SAME ROUTE. 060 KHAYELITSHA - MDANTSANE _____ FROM KHAYELITSHA LEFT INTO MEW WAY, LEFT ONTO R300, RIGHT ONTO N1 ALONG N1 TO BEAUFORT WEST RIGHT ONTO R61 TO ABERDEEN, RIGHT ONTO R63 TO KEISKAMMAHOEK, PROCEED ALONG R352 TO TANDALA, LEFT ONTO N2 TO KING WILLIAMS TOWN, RIGHT INTO WELLINGTON STREET TO TAXI RANK IN KING WILLIAMS TOWN, MDANTSANE AND RETURN THE SAME ROUTE. 061 KHAYELITSHA - MDANTSANE _____ FROM KHAYELITSHA LEFT INTO MEW WAY, RIGHT ONTO N2, PAST SOMERSET WEST, GRABOUW, CALEDON, SWELLENDAM, RIVERSDALE, GEORGE, KNYSNA, HUMANSDORP, PORT ELIZABETH, GRAHAMSTOWN TO FISH RIVER NEAR PEDDIE AND RAY TO KING WILLIAMS TOWN MDANTSANE AND RETURN THE SAME ROUTE. E97 KHAYELITSHA - MDANTSANE _____ FROM TAXI RANK AT THE TREK GARAGE IN KHAYELITSHA, INTO LANSDOWNE ROAD, LEFT INTO MEW WAY, RIGHT ONTO N2, ALONG N2 TO PORT ELIZABETH, INTO R72, ALONG R72 TO TAXI RANK IN MDANTSANE AND RETURN ALONG THE SAME ROUTE SUBJECT TO THE CONDITION THAT ON THE FORWARD JOURNEY NO PASSENGERS ARE PICKED -UP AFTER LEAVING KHAYELITSHA AND ON THE RETURN JOURNEY NO PASSENGERS ARE DROPPED-OFF BEFORE REACHING KHAYELITSHA. M51 KHAYELITSHA - MATATIELE _____ FROM TAXI RANK AT THE TREK GARAGE IN LANSDOWNE ROAD KHAYELITSHA, LEFT TNTO MEW-WAY, LEFT ONTO R300, ONTO N1 ALONG N1 TO BEAUFORT WEST, INTO DONKIN STREET, RIGHT INTO VOORTREKKER STREET, INTO R61 TO ABERDEEN, LEFT ONTO R57 TO GRAAF REINET, LEFT ONTO N10 TO MIDDELBURG, LEFT ONTO R58 TO STEYNSBURG, MOLTENO, DORDRECHT, ELLIOT, INDWE, MACLAER, MOUNT FLETCHER STRAIGHT TO MATATIELE AND RETURN THE SAME ROUTE. E20 KHAYELITSHA - TSOLO _____ FROM TAXI RANK AT THE TREK GARAGE KHAYELITSHA, INTO LANSDOWNE ROAD, LEFT INTO MEW WAY, LEFT ONTO N2, ALONG N2, LEFT ONTO R300 TOWARDS N1, ONTO N1, ALONG N1 TO RICHMOND, RIGHT ONTO R398, ALONG R398 TO MIDDELBURG, ONTO R56, ALONG R56 TO INDWE, RIGHT ONTO R396, ALONG R396 TO TAXI RANK AT TSOLO AND RETURN ALONG THE SAME ROUTE. F61 KHAYELITSHA - TELLE BRIDGE _____

FROM TAXI RANK AT TREK GARAGE IN LANSDOWNE ROAD KHAYELITSHA, LEFT INTO MEW WAY, LEFT ONTO N2, ALONG N2 TO R300, ONTO R300 TO N1, ONTO N1 TO COLESBERG, RIGHT ONTO R58 TO LADY GREY, RIGHT ONTO R393 TO STERKSPRUIT ONTO PALMIET ΑТ TELLE BRIDGE AND RETURN ALONG THE SAME ROUTE. KHAYELITSHA - EAST LONDON _____ FROM KHAYELITSHA, LEFT ONTO R300, ONTO N1, ALONG N1, TO BEAUFORT WEST, RIGHT INTO R61 TOWARDS GRAAF REINET, PEASTON, THROUGH JANSENVILLE, SOMERSET, BISHO, MDANTSANE, EAST LONDON AND RETURN THE SAME ROUTE. KHAYELITSHA - JOHNANNESBURG FROM KHAYELITSHA INTO MEW WAY, RIGHT INTO N2 LEFT TO R300 ONTO N1 ALONG Ν1 TO LAINGSBURG, BEAUFORT WEST STRAIGHT INTO N1, THREE SISTER, TURN LEFT N12 VICTORIA WEST BRITSTOWN, HOPE TOWN, BLOEMHOF, KIMBERLEY, WARRENTON, HOPSTAD, VENTERSDORP, POTCHEFSTROOM, JOHANNESBURG AND RETURN. OP.8247651. (2) SAWULE MZWANDILE DAVID MD ID NO 5712125849088. (3) DISTRICT: MOSSELBAAI. POSTAL ADDRESS: P.O. BOX 806, DAGAMASKOP, MOSSEL BAY, 6501. (4) NEW APPLICATION. (5) 1 X 15 PASSENGERS. (6) THE CONVEYANCE OF TAXI PASSENGERS. (7) AUTHORITY: 858 MOSSEL BAY -MOSEL BAY _____ FROM THE TAXI RANK IN MOSSEL BAY TO POINTS WITHIN THE MUNICIPAL AREA OF MOSSEL BAY AND RETURN. N1 MOSSEL BAY -STERKSPRUIT ------FROM MOSSELBAY TAXI RANK MAYIXHALE STREET, KWANONQABA RANK, LEFT IN LOUIS FOURIE ROAD, LEFT IN LINK ROAD ON N2 OFFRAMP, GEORGE AIRPORT (MR347), JOIN TR101 TO BLANCO AND PROCEED WITH N9, UNIONDALE, WILLOWMORE, ABERDEEN, GRAAF-REINETTE, MIDDELBURG, TURN LEFT JOIN R61, TO STEYNBURG, PROCEED STRAIGHT AND TURN LEFT, BURGERSDORP, ALIWAL NORTH, TURN LEFT, LADY GREY, TURN LEFT TO STERKSPRUIT AND RETURN, SUBJECT TO THE CONDITION THAT NO PASSENGERS ARE TO BE PICKED UP AFTER LEAVING MOSSELBAY AND ON THE RETURN JOURNEY THAT NO PASSENGERS ARE TO BE SET DOWN BEFORE REACHING MOSSELBAY. N2 MOSSEL BAY -UMTATA _____ FROM MOSSELBAY TAXI RANK MAYIXHALE STREET, KWANONQABA RANK, LEFT IN LOUIS FOURIE ROAD, LEFT IN LINK ROAD ON N2 OFFRAMP, VIA GEORGE AIRPORT (MR347), JOIN TR101 TO BLANCO AND PROCEED WITH N9, UNIONDALE, WILLOWMORE, ABERDEEN, GRAAF- REINETTE, TURN RIGHT TO CRADOCK, TARKASTAD, QUEENSTOWN, COFIMVABA, ENGCOBO MTATA AND RETURN SUBJECT TO THE CONDITION THAT NO PASSENGERS ARE ТΟ BE PICKED UP AFTER LEAVING MOSSELBAY AND ON THE RETURN JOURNEY THAT NO PASSENGERS TO BE SET DOWN BEFORE REACHING MOSSELBAY. N3 MOSSEL BAY -VAALBANK (QUEENSTOWN) FROM MOSSELBAY TAXI RANK MAYIXHALE STREET KWANONQABA RANK, LEFT IN LOUIS FOURIE ROAD, LEFT IN LINK ROAD ON N2 OFFRAMP, GEORGE AIRPORT (MR347), JOIN TR101 TO BLANCO AND PROCEED WITH N9 UNIONDALE, WILLOWMORE, ABERDEEN,

GRAAF-

REINETTE TURN RIGHT TO CRADOCK, TARKASTAD, QUEENSTOWN TO VAALBANK AND RETURN SUBJECT TO THE CONDITION THAT NO PASSENGERS ARE PICKED UP AFTER LEAVING MOSSELBAY AND ON THE RETURN JOURNEY THAT NO PASSENGERS TO BE SET DOWN BEFORE REACHING MOSSELBAY. ABOVE ROUTES ARE SUBJECT TO THE FOLLOWING CONDITIONS: _____ A.THAT NO PASSENGERS ARE PICKED UP AT ANY OTHER TAXI RANK. B.THE VEHICLE MUST BE REGISTERED IN THE NAME OF THE LICENCE HOLDER. C.THE HOLDER OF THIS LICENCE IS PROHIBITED FROM ENTERING INTO ANY AGREEMENT WHEREBY ANOTHER PARTY IS PERMITTED TO UNDERTAKE ROAD TRANSPORTATION FOR OWN GAIN UNDER AUTHORITY OF THIS LICENCE. D.THE COMPLETE ROUTE MUST BE TRAVERSED AND NOT ONLY A PORTION OF IT. E..THE AUTHORITY IS REVIEWABLE AT ANY TIME. F. THE PASSENGERS MUST BE PROTECTED BY A VALID PASSENGER LIABILITY INSURANCE COVER. SUBJECT TO THE CITY'S CONDITIONS:-F. THE AUTHORISED VEHICLE WHILST IN A PUBLIC TRANSPORT FACILITY, INCLUDING Α HOLDING AREA THAT IS PROVIDED FOR IT BY THE CITY OF CAPE TOWN, IS OPERATED IN ACCORDANCE WITH ANY MANAGEMENT PROCEDURES, AND/OR REGULATIONS THAT THE CITY HAS PUT IN PLACE AT THAT FACILITY. G. THE LICENCE HOLDER REMAINING A REGISTERED MEMBER OF THE TAXI ASSOCIATION OF WHICH HE OR SHE WAS A MEMBER AT THE DATE OF APPLICATION FOR THIS LICENCE.IN THE EVENT OF THE APPLICANT LEAVING HIS/HER TAXI ASSOCIATION OF WHICH HE/SHE WAS A MEMBER AT THE TIME OF GRANTING OF THIS OPERATING LICENCE THE APPLICANT SHALL FOREFEIT HIS/HER OPERATING LICENCE. ADDITIONAL AUTHORITY -------CHARTER SERVICES _____ FROM THE PICK-UP POINTS WITHIN MOSSEL BAY TO THE POINS WITHIN THE REPUBLIC OF SOUTH AFRICA AND RETURN. SUBJECT TO THE FOLLOWING CONDITIONS:-(A) NEITHER THE OPERATOR NOR THE DRIVER CHARGES THE PASSENGERS INDIVIDUAL FARES (B) THE PERSON HIRING THE SERVICE HAS THE RIGHT TO DECIDE THE ROUTE, DATE AND TIME OF TRAVEL; AND (C) THE PASSENGERS ARE CONVEYED TO A COMMON DESTINATION; (D)THIS OPERATING LICENCE IS ONLY VALID WHILST THE PASSENGERS ARE PROTECTED BY A VALID PASSENGER LIABILITY INSURANCE COVER. (E) THIS AUTHORITY DOES NOT ENTITLE THE VEHICLE TO MAKE USE OF MUNICIPAL TAXI RANKS AND/OR BUS RANKS. OP.8248126. (2) LISA THEMBALETU ATTWEL AT ID NO 7610265673086. (3) DISTRICT: WYNBERG. POSTAL ADDRESS: 2272 KHAKA STREET, VILLAGE 3 BROWN FARM, PHIIPPI, 7750. (4) ADDITIONAL AUTHORITY, PERMIT NO. 1783778/0 FROM LISA THEMBALETU ATTWEL AT (15 X PASSENGERS, DISTRICT: WYNBERG). (5) 1 X 15 PASSENGERS. (6) THE CONVEYANCE OF TAXI PASSENGERS. (7) AUTHORITY: Permit No. 1783778/0 J15 SAMORA MARCHEL CLAREMONT ** *****

FROM SAMORA MACHEL INTO OLIVER TAMBO DRIVE, RIGHT INTO VANGUARD DRIVE, LEFT INTO LANSDOWNE ROAD, RIGHT INTO JAN SMUTS DRIVE, LEFT INTO LTURFHALL ROAD, RIGHT INTO PRINCE ARTHUR ROAD, LEFT INTO LANSDOWNE ROAD, RIGHT INTO FIR STREET TO TAXI RANK IN CAREMONT AND RETURN. ADDITIONAL AUTHORITY _____ 5 GUGULETU - CLAREMONT _____ FROM TAXI RANK AT NY 1 AND KLIPFONTEIN ROAD GUGULETU, RIGHT INTO NY 1, LEFT INTO NY 75, RIGHT INTO NY 72, RIGHT INTO LANSDOWNE ROAD, RIGHT INTO JAN SMUTS DRIVE, LEFT INTO TURFHALL ROAD, RIGHT INTO PRINCE ARTHUR ROAD, LEFT INTO LANSDOWNE ROAD, ALONG LANSDOWNE ROAD WHICH BECOMES STANHOPE ROAD, RIGHT INTO STATION ROAD TO TAXI RANK AT RAILWAY STATION CLAREMONT AND RETURN ALONG THE SAME ROUTE. 12 NYANGA - WYNBERG _____ FROM TAXI RANK AT NYANGA, ALONG EMMS DRIVE, RIGHT INTO LANSDOWNE ROAD TO WETTON CIRCLE, ALONG WETTON ROAD, LEFT INTO MORON ROAD TO TAXI RANK AT WYNBERG AND RETURN AS FOLLOWS: RIGHT INTO CHURCH STREET, RIGHT INTO EGHAM STREET, RIGHT INTO WETTON ROAD, ALONG WETTON ROAD TO WETTON CIRCLE, INTO LANSDOWNE ROAD, INTO EMMS DRIVE TO NYANGA TAXI RANK NYANGA. 13 NYANGA - CLAREMONT _____ FROM TAXI RANK AT NYANGA, ALONG EMMS DRIVE, RIGHT INTO LANSDOWNE ROAD, RIGHT INTO JAN SMUTS DRIVE, LEFT INTO TURFHALL ROAD, RIGHT INTO PRINCE ARTHUR ROAD, LEFT INTO LANSDOWNE ROAD WHICH BECOMES STANHOPE ROAD, RIGHT INTO STATION ROAD TO TAXI RANK AT CLAREMONT RAILWAY STATION AND RETURN ALONG THE SAME ROUTE. I60 NYANGA - GUGULETU _____ FROM NYANGA INTO EMMS DRIVE, LEFT INTO TERMINUS ROAD, RIGHT INTO NY78, LEFT INTO NY5, RIGHT INTO NY6, LEFT INTO NY108, LEFT INTO NY1, LEFT INTO NY3 WHICH BECOMES TERMINUS ROAD, RIGHT INTO TERMINUS ROAD TO NYANGA TAXI RANK. 397 GUGULETU - WYNBERG _____ FROM TAXI RANK IN GUGULETU INTO NY 1, ALONG NY 1 TO LANSDOWNE ROAD, AROUND WETTON CIRCLE, INTO WETTON ROAD, ALONG WETTON ROAD, OVER ROSMEAD AVE, LEFT INTO MORON ROAD TO TAXI RANK IN WYNBERG AND RETURN AS FOLLOWS: INTO CHURCH STREET, RIGHT INTO EGHAM ROAD, RIGHT INTO WETTON ROAD, AROUND WETTON CIRCLE, INTO LANSDOWNE ROAD, INTO NY 1. 429 CROSS ROADS - CLAREMONT _____ FROM TAXI RANK IN CROSS ROADS, INTO LANSDOWNE ROAD, RIGHT INTO JAN SMUTS DRIVE, LEFT INTO TURFHALL ROAD, RIGHT INTO PRINCE ARTHUR STREET, LEFT TNTO LANSDOWNE ROAD, ALONG LANSDOWNE ROAD, LEFT INTO STANHOPE ROAD, RIGHT INTO STATION ROAD TO TAXI RANK IN STATION ROAD CLAREMONT AND RETURN ALONG THE SAME ROUTE. I60 NYANGA - GUGULETU _____

FROM NYANGA INTO EMMS DRIVE, LEFT INTO TERMINUS ROAD, RIGHT INTO NY78, LEFT INTO NY5, RIGHT INTO NY6, LEFT INTO NY108, LEFT INTO NY1, LEFT INTO NY3 WHICH BECOMES TERMINUS ROAD, RIGHT INTO TERMINUS ROAD TO NYANGA TAXI RANK. 161 NYANGA - PHILIPPI - LOWER CROSS ROADS _____ FROM NYANGA TAXI RANK, LEFT INTO EMMS DRIVE, WHICH BECOMES NQWEBEBE ROAD, RIGHT INTO INGULUBE ROAD, RIGHT INTO SHELVIT ROAD, LEFT INTO GUNFLOWER ROAD TO THE TEMPORAL TAXI RANK NEXT TO THE POLICE STATION AND RETURN. I62 GUGULETU - NYANGA _____ FROM EYONA TAXI RANK, INTO NY1 LEFT INTO NY3, RIGHT INTO EMMS DRIVE TO THE NYANGA TAXI RANK AND RETURN. 163 GUGULETU - PHILIPPI - LOWER CROSS ROADS _____ FROM GUGULETU EYONA TAXI RANK, LEFT INTO NY1, LEFT INTO LANSDOWNE ROAD, RIGHT INTO MOWOOD ROAD, RIGHT INTO RUTH FIRST ROAD, RIGHT INTO NQWEBEBA, RIGHT INTO INGULUBE ROAD RIGHT INTO SHELVIT ROAD, LEFT INTO GUNFLOWER ROAD, TO THE TEMPORAL RANK NEXT TO THE POLICE STATION AND RETURN. 175 NYANGA - WYNBERG VIA LOWER CROSS ROAD VIA PHILIPPI _____ FROM NYANGA TAXI RANK, LEFT INTO EMMS DRIVE, LEFT INTO LANSDOWNE ROAD, RIGHT INTO STOCK ROAD, RIGHT INTO GUN FLOWER ROAD, LEFT INTO SHELVIT ROAD, LEFT INTO INGULUBE ROAD, RIGHT INTO NGWEBEBA ROAD, LEFT INTO RUTH FIRST, RIGHT INTO MOWOOD ROAD, LEFT INTO LANSDOWNE ROAD AROUND WETTON CIRCLE, INTO THOMAS ROAD TO THE WYNBERG TAXI RANK AND RETURN. 176 NYANGA - CLAREMONT VIA GUGULETU _____ FROM NYANGA TAXI RANK INTO EMMS DRIVE, LEFT INTO NY73, RIGHT INTO NY1, TNTO EYONA TAXI RANK, INTO NY1, INTO KLIPFONTEIN ROAD IN GUGULETU, RIGHT INTO NY75, RIGHT INTO NY72, RIGHT INTO LANSDOWNE ROAD, RIGHT INTO JAN SMUTS DRIVE, LEFT INTO TURFHALL ROAD, RIGHT INTO PRINCE ARTHUR ROAD, LEFT INTO LANSDOWNE ROAD, ALONG LANSDOWNE ROAD WHICH BECOMES STANHOPE ROAD, RIGHT INTO STATION ROAD TO TAXI RANK AT RAILWAY STATION CLAREMONT AND RETURN ALONG THE SAME ROUTE. 177 NYANGA - CLAREMONT VIA GUGULETU FROM NYANGA TAXI RANK, RIGHT INTO EMMS DRIVE, LEFT INTO TERMINUS ROAD, RIGHT INTO NY78, LEFT INTO NY5, RIGHT INTO NY6, LEFT INTO NY108 BECOMES KLIPFONTEIN ROAD, INTO TAXI RANK INTO KLIPFONTEIN ROAD, LEFT INTO DUINEFONTEIN ROAD, RIGHT INTO TURFHALL ROAD, RIGHT INTO PRINCE ARTHUR ROAD, LEFT INTO LANSDOWNE ROAD, ALONG LANSDOWNE ROAD WHICH BECOMES STANHOPE STREET, RIGHT INTO STATION ROAD, CLAREMONT AT RAILWAY STATION, CLAREMONT AND RETURN ALONG SAME ROUTE. 178 NYANGA - CLAREMONT VIA PHILLIPPI ______ FROM TAXI RANK IN NYANGA, LEFT INTO EMMS DRIVE, WHICH BECOMES INGULUBE ROAD, INTO PHILLIPPI TAXI RANK INTO INGULUBE ROAD, LEFT INTO LANSDOWNE

ROAD, RIGHT INTO JAN SMUTS DRIVE, LEFT INTO TURFHALL ROAD, RIGHT INTO PRINCE ARTHUR ROAD, LEFT INTO LANSDOWNE ROAD, INTO STANHOPE ROAD, RIGHT

INTO STATION ROAD, TO TAXI RANK AT CLAREMONT RIALWAY STATION CLAREMONT AND RETURN ALONG THE SAME ROUTE. 179 NYANGA - CLAREMONT VIA CROSS ROAD _____ FROM NYANGA TAXI RANK, LEFT INTO EMMS DRIVE, RIGHT INTO SITHANDATHU ROAD, INTO CROSS ROADS INFORMAL TAXI RANK INTO STOCK ROAD, RIGHT INTO LANSDOWNE ROAD, RIGHT INTO JAN SMUTS DRIVE, LEFT INTO TURFHALL ROAD, RIGHT INTO PRINCE ARTHUR STREET, LEFT INTO LANSDOWNE ROAD, ALONG LANSDOWNE ROAD, LEFT INTO STANHOPE ROAD, RIGHT INTO STATION ROAD TO TAXI RANK IN STATION ROAD, CLAREMONT AND RETURN ALONG THE SAME ROUTE. 180 NYANGA - WYNBERG VIA GUGULETU FROM NYANGA TAXI RANK RIGHT INTO EMMS DRIVE, LEFT INTO TERMINUS ROAD, TNTO NY3, RIGHT INTO NY1, RIGHT INTO EYONA RANK, LEFT INTO NY1, INTO LANSDOWNE ROAD, AROUND WETTON CIRCLE, ALONG WETTON ROAD, OVER ROSMEAD AVE, LEFT TNTO MOROM ROAD TO TAXI RANK IN WYNBERG AND RETURN AS FOLLOWS: INTO CHURCH STREET, RIGHT INTO EGHAM STREET, RIGHT INTO WETTON ROAD, REST OF ROUTE IS THEN THE SAME AS THE FORWARD JOURNEY. 181 NYANGA - WYNBERG VIA PHILLIPPI _____ FROM NYANGA TAXI RANK, LEFT INTO EMMS DRIVE WHICH BECOMES INGULUBE ROAD, INTO PHILLIPPI TAXI RANK INTO INGULUBE ROAD, LEFT INTO LANSDOWNE ROAD, AROUND WETTON CIRCLE INTO WETTON ROAD, ALONG WETTON ROAD OVER ROSMEAD AVENUE, LEFT INTO MOROM ROAD, INTO TAXI RANK IN WYNBERG AND RETURN AS FOLLOWS: INTO CHURCH STREET, INTO EGHAM STREET, RIGHT INTO WETTON ROAD, REST OF ROUTE IS THE SAME AS THE FORWARD JOURNEY. 182 NYANGA - WYNBERG VIA CROSS ROADS _____ FROM NYANGA TAXI RANK, LEFT INTO EMMS DRIVE, RIGHT INTO SITHANDATHU ROAD, LEFT INTO CROSS ROAD INFORMAL TAXI RANK, INTO STOCKS ROAD, RIGHT INTO LANSDOWNE ROAD, TO WETTON CIRCLE, INTO WETTON ROAD, LEFT INTO MOROM ROAD ΤO TAXI RANK AT WYNBERG AND RETURN AS FOLLOWS: INTO CHURCH STREET INTO EGHAM STREET, RIGHT INTO WETTON ROAD, REST OF ROUTE IS THEN THE SAME AS THE FORWARD JOURNEY. 196 NYANGA - GAUTENG _____ FROM NYANGA TAXI RANK, TURN RIGHT INTO EMM'S DRIVE, TURN RIGHT INTO TERMINUS ROAD, TURN LEFT INTO NTLANGANISO ROAD PROCEED STRAIGHT INTO M22, TURN RIGHT INTO R300, TURN RIGHT INTO N1 PAARL, INTO HUGUENOT TUNNEL INTO WORCESTER, INTO TOUWS RIVER, INTO N1 LAINGSBURG, INTO N1 BEAUFORT WEST, INTO N1 THREE SISTERS, TURN LEFT INTO N12 VICTORIA WEST, INTO N12 BRITS TOWN, INTO N12 HOPE TOWN, INTO N12 KIMBERLEY, INTO N12 WARRENTON, INTO CARLTONVILLE, TURN RIGHT INTO M1 PROCEED STRAIGHT INTO SMITH STREET, TURN RIGHT INTO WANDERES STREET TO TAXI RANK IN GAUTENG AND RETURN. 197 NYANGA - GAUTENG -------FROM NYANGA TAXI RANK, TURN RIGHT INTO EMM'S DRIVE, TURN RIGHT INTO TERMINUS ROAD, TURN LEFT INTO NTLANGANISO ROAD, PROCEED STRAIGHT INTO M22, TURN RIGHT INTO R300, TURN RIGHT INTO N1 PAARL, INTO HUGUENOT TUNNEL, INTO WORCESTER INTO TOUWS RIVER INTO N1 LAINGSBURG, INTO N1 BEAUFORT WEST,

G12-080082-C

N1 THEE SISTERS, INTO N1 RICHMOND, INTO HANOVER INTO COLESBURG, TURN LEFT INTO N1 INTO BLOEMFONTEIN, TURN RIGHT INTO CHURCH STREET, PROCEED STRAIGHT INTO TAXI RANK IN BLOEMFONTEIN DROP-OFF BACK INTO CHURCH STREET, TURN RIGHT INTO N1 INTO N5 INTO WINBURG, TURN LEFT INTO N1 INTO VENTERSBURG, INTO KROONSTAD N1, INTO THE TOLLGATE INTO SMITH STREET AND RETURN RIGHT INTO WANDERES STREET TO TAXI RANK IN GAUTENG AND RETURN. C12 PHILIPPI - CLAREMONT ------FROM PHILLIPI STATION, INTO NGULUBE ROAD, LEFT INTO LANSDOWNE ROAD, RIGHT INTO JAN SMUTS DRIVE, LEFT INTO TURFHALL ROAD, RIGHT INTO PRINCE ARTHUR ROAD, LEFT INTO LANSDOWNE ROAD, INTO STANHOPE ROAD, RIGHT INTO STATION ROAD TO TAXI RANK AT CLAREMONT RAILWAY STATION CLAREMONT AND RETURN ALONG THE SAME ROUTE. C60 NYANGA - MATATIELE _____ FROM THE TAXI RANK IN NYANGA, INTO SITHANDDATU DRIVE, LEFT INTO ZWELITSHA DRIVE, LEFT INTO MILLER ROAD, RIGHT INTO OWEN ROAD, RIGHT INTO KLIPFONTEIN ROAD, LEFT INTO QUARRY ROAD, RIGHT INTO SETTLERS WAY (N2), LEFT ONTO R300, RIGHT ONTO N1, ALONG N1 TO HANOVER, LEFT ONTO N10 TO MIDDELBURG, LEFT ONTO R58 TO MATATIELE AND RETURN ALONG THE SAME ROUTE. J7 JOE-BURG (CROSS ROAD) - CLAREMONT FROM JOE-BURG TAXI RANK LANSDOWNE ROAD, PROCEED DOWN LANSDOWNE ROAD, TURN RIGHT INTO JAN SMUTS DRIVE, THEN LEFT INTO TURFHALL ROAD, THEN RIGHT INTO PRINCE ARTHUR ROAD, THEN LEFT INTO LANSDOWNE ROAD, THEN RIGHT INTO FIR ROAD TO THE CLAREMONT TAXI RANK AND RETURN. J25 NYANGA - MOUNT FLETCHER _____ FROM NYANGA RANK ONTO VANGUARD DRIVE ONTO N1, PAARL ROUTE VIA MBEKWENI PAARL VIA WORCESTER, LAINGSBURG, BEAUFORT WEST TO GRAAFF-REINET ONTO R61 ΤO CRADOCK, TARKASTAD, QUEENSTOWN, LADY FRERE ONTO R56 TO ELLIOT, MACLEAR TO MOUNT FLETCHER AND RETURN. J98 NYANGA - QUEENSTOWN -------FROM TAXI RANK IN NYANGA, INTO SITHANDDATU DRIVE, LEFT INTO ZWELITSHA DRIVE, LEFT INTO MILLER ROAD, RIGHT INTO OWEN ROAD, RIGHT INTO KLIPFONTEIN ROAD, LEFT INTO QUARRY ROAD, RIGHT INTO SETTLERS WAY (N2), LEFT ONTO R300, RIGHT ONTO N1, ALONG N1 TO BEAUFORT WEST, RIGHT ONTO R61, ALONG R61 TO ABERDEEN, LEFT ONTO R57 TO GRAAFF REINET, RIGHT ONTO R61 TO QUEENSTOWN, RIGHT INTO ROBERTSON ROAD, RIGHT INTO CALDERWOOD STREET TO TAXI RANK IN CALDERWOOD STREET, QUEENSTOWN AND RETURN ALONG THE SAME ROUTE. H10 NYANGA - LADY FRERE FROM TAXI RANK AT NYANGA, RIGHT INTO EMMS DRIVE, RIGHT INTO SITHANDATHU

STREET, LEFT INTO NTLANGANO STREET, INTO BORCHARDS QUARRY ROAD, LEFT ONTO N2 ONTO R300 ONTO N1, ALONG N1 TO BEAUFORT WEST, IN DONKIN STREET, RIGHT INTO VOORTREKKER STREET, INTO R61, ALONG R61 TO ABERDEEN, LEFT ONTO R57 TO GRAAFF- REINET, INTO KOLLEGE STREET TO CHURCH STREET GRAAFF- REINET, RIGHT TO CALEDON STREET, ALONG R57 THEN ALONG THE R61 TO CRADOCK, INTO MORTIMER STREET, CRADOCK, ALONG R32 TO COOKHOUSE BACK ALONG R32 TO CRADOCK, THEN ALONG R61 TO QUEENSTOWN, RIGHT INTO ROBERTSON ROAD, RIGHT INTO CALDERWOOD STREET TO TAXI RANK IN CALDERWOOD STREET, QUEENSTOWN RIGHT INTO CATHCART ROAD, ALONG R61 TO TAXI RANK IN LADY FRERE AND RETURN ALONG THE SAME ROUTE. L5 DELFT - WYNBERG VIA CLAREMONT FROM THE TAXI RANK BETWEEN MANGO ROAD AND DELFT MAIN ROAD, LEFT INTO DELFT MAIN ROAD, TURN LEFT INTO SHEFFIELD ROAD, TURN RIGHT INTO LANSDOWNE ROAD, TURN RIGHT INTO JAN SMUTS DRIVE, LEFT INTO TURFHALL ROAD, RIGHT INTO PRINCE ARTHUR ROAD, RIGHT INTO LANSDOWNE ROAD WHICH BECOMES STANHOPE ROAD, RIGHT INTO STATION ROAD TO TAXI RANK AT CLAREMONT RAILWAY STATION. FROM TAXI RANK IN CLAREMONT INTO NEWRY ROAD, LEFT INTO MAIN ROAD, ALONG THE MAIN ROAD, LEFT INTO WETTON ROAD, WYNBERG ALONG WETTON ROAD, INTO OLD WETTON ROAD, RIGHT INTO THOMAS ROAD TO TAXI RANK IN MORON ROAD WYNBERG. L35 LOWER CROSSROADS - WYNBERG _____ FROM THE TAXI RANK IN QWANGI STREET, TURN RIGHT INTO STOCK ROAD, TURN LEFT INTO LANSDOWNE ROAD TO WETTON CIRCLE ALONG WETTON ROAD, TURN LEFT INTO MORON ROAD TO TAXI RANK AT WYNBERG AND RETURN AS FOLLOWS: RIGHT INTO CHURCH STREET INTO EGHAM STREET, INTO WETTON ROAD ALONG WETTON ROAD TO WETTON CIRCLE INTO LANSDOWNE ROAD, TURN RIGHT INTO EISLEBEN ROAD, TURN LEFT INTO SYMPHONY WAY, TURN RIGHT INTO SPORT ROAD, TURN LEFT INTO NONDLWANA ROAD, TURN RIGHT INTO THEKWANE ROAD, TURN LEFT INTO LANSDOWNE ROAD LEFT TO INDWE STREET, TURN LEFT INTO MYEZO DRIVE, TURN RIGHT INTO LUZUKO DRIVE, INTO NGQWANGI ROAD TO LOWER CROSS ROADS TAXI RANK. L36 PHILIPPI - WYNBERG _____ FROM PHILLIPI STATION, INTO NGULUBE ROAD, LEFT INTO LANSDOWNE ROAD TO WETTON CIRCLE ALONG WETTON ROAD, LEFT INTO MORON ROAD TO TAXI RANK AT WYNBERG AND RETURN AS FOLLOWS: RIGHT INTO CHURCH STREET, RIGHT INTO EGHAM, RIGHT INTO WETTON ROAD, ALONG WETTON ROAD TO WETTON CIRCLE INTO LANSDOWNE ROAD, RIGHT INTO MONWOOD ROAD, TURN RIGHT TO RUTHFIRST ROAD, TURN RIGHT ТО NQWEBEBA STREET, LEFT TO NGULUBE ROAD, TURN LEFT TO NGQWANGI ROAD, TURN LEFT TO NTLOYIYA ROAD, TURN LEFT INTO SYMPHONY WAY, TURN LEFT INTO NGULUBE ROAD TO PHILLIPI TAXI RANK. L37 DELFT - WYNBERG AND RETURN _____ FROM THE TAXI RANK BETWEEN MANGO ROAD AND DELFT MAIN ROAD, LEFT INTO DELFT MAIN ROAD, TURN LEFT INTO SHEFFIELD ROAD, TURN RIGHT INTO LANSDOWNE ROAD ΤO WETTON CIRCLE INTO WETTON ROAD, LEFT INTO MORON ROAD TO TAXI RANK AT WYNBERG AND RETURN AS FOLLOWS: TURN RIGHT INTO MONWOOD ROAD, TURN RIGHT ТО RUTHFIRST ROAD, TURN RIGHT TO NQWEBEBA STREET, LEFT TO NGULUBE ROAD, TURN

RIGHT INTO SHEFFIELD ROAD INTO DELFT MAIN ROAD TO THE DELFT TAXI RANK. L38 LOWER CROSSROADS - WYNBERG VIA CLAREMONT ------FROM THE TAXI RANK IN NGQWANGI STREET, TURN RIGHT INTO STOCK ROAD, TURN LEFT INTO LANSDOWNE ROAD, RIGHT INTO JAN SMUTS DRIVE, LEFT INTO TURFHALL ROAD, RIGHT INTO PRINCE ARTHUR ROAD, LEFT INTO LANSDOWNE ROAD WHICH BECOMES STANHOPE ROAD, RIGHT INTO STATION ROAD TO TAXI RANK AT CLAREMONT RAILWAY STATION. FROM THE TAXI RANK IN CLAREMONT INTO NEWRY ROAD, TURN LEFT INTO MAIN ROAD, ALONG MAIN ROAD, LEFT INTO WETTON ROAD WYNBERG, ALONG WETTON ROAD, INTO OLD WETTON ROAD, RIGHT INTO THOMAS ROAD TO TAXI RANK IN WYNBERG. L41 SAMORA MACHEL - WYNBERG _____ FROM SAMORA MACHEL INFORMAL TAXI RANK INTO OLIVER TAMBO DRIVE RIGHT INTO VANGUARD DRIVE LEFT INTO LANSDOWNE ROAD AROUND THE CIRCLE INTO WETTON LEFT INTO MAROM ROAD LEFT INTO THOMAS ROAD TO THE WYNBERG TAXI RANK AND RETURN. M52 NYANGA - ST. MARKS _____ FROM NYANGA RANK VIA PAARL, TOUWSRIVER, LAINGSBURG, BEAUFORT WEST, ABERDEEN, GRAAF REINETT, TARKASTAD, QUEENSTOWN TO ST MARKS AND RETURN. M27 SAMORA MACHEL - CLAREMONT _____ FROM SAMORA MACHEL INTO OLIVER TAMBO DRIVE RIGHT INTO VANGUARD DRIVE RIGHT INTO LANSDOWNE ROAD LEFT INTO NY1 LEFT INTO KLIPFONTEIN ROAD LEFT INTO SILVERSTREAM ROAD RIGHT INTO DOROTHY MAHLANGU STREET LEFT INTO DUINEFONTEIN ROAD RIGHT TURFHALL ROAD RIGHT INTO PRINCE ARTHUR ROAD LEFT INTO LANSDOWNE ROAD WHICH BECOMES STANHOPE ROAD RIGHT INTO FIR STREET TO CLAREMONT TAXI RANK AND RETURN. A53 NYANGA - UMTATA _____ FROM THE TAXI RANK IN NYANGA, INTO SITHANDDATU DRIVE, LEFT INTO ZWELITSHA DRIVE, LEFT INTO MILLER ROAD, RIGHT INTO OWEN ROAD, RIGHT INTO KLIPFONTEIN ROAD, LEFT INTO QUARRY ROAD, RIGHT INTO SETTLERS WAY (N2), LEFT ONTO R300, RIGHT ONTO N1, ALONG N1 TO BEAUFORT WEST, RIGHT ONTO R61, ALONG R61 TO ABERDEEN, LEFT ONTO R57 TO GRAAF-REINET, RIGHT ONTO R61 TO TAXI RANK IN UMTATA AND RETURN ALONG THE SAME ROUTE. A54 NYANGA - TELLE BRIDGE _____ FROM THE TAXI RANK IN NYANGA, INTO SITHANDDATU DRIVE, LEFT INTO ZWELITSHA DRIVE, LEFT INTO MILLER ROAD, RIGHT INTO OWEN ROAD, RIGHT INTO KLIPFONTEIN ROAD, LEFT INTO QUARRY ROAD, RIGHT INTO SETTLERS WAY (N2), LEFT ONTO R300. RIGHT ONTO N1, ALONG N1 TO COLESBERG, RIGHT ONTO R58 TO LADY GREY, RIGHT ONTO R393 TO STERKSPRUIT ONTO PALMIET AT TELLE BRIDGE AND RETURN ALONG THE SAME ROUTE. A55 NYANGA - KING WILLIAMSTOWN -----FROM THE TAXI RANK IN NYANGA, INTO SITHANDDATU DRIVE, LEFT INTO ZWELITSHA DRIVE, LEFT INTO MILLER ROAD, RIGHT INTO OWEN ROAD, RIGHT INTO KLIPFONTEIN ROAD, LEFT INTO QUARRY ROAD, RIGHT INTO SETTLERS WAY (N2), LEFT ONTO R300, RIGHT ONTO N1, ALONG N1 TO BEAUFORT WEST, RIGHT ONTO R61, ALONG R61 TO ABERDEEN, LEFT ONTO R57 TO GRAAF-REINET, RIGHT ONTO R63 TO KEISKAMMAHOEK, PROCEED ALONG R352 TO TANDALA, LEFT ONTO N2 TO KING WILLIAMS TOWN, RIGHT INTO WELLINGTON STREET TO TAXI RANK IN KING WILLIAMS TOWN AND RETURN ALONG THE SAME ROUTE. A56 NYANGA - EAST LONDON _____ FROM THE TAXI RANK IN NYANGA, INTO SITHANDDATU DRIVE, LEFT INTO ZWELITSHA DRIVE, LEFT INTO MILLER ROAD, RIGHT INTO OWEN ROAD, RIGHT INTO KLIPFONTEIN ROAD, LEFT INTO QUARRY ROAD, RIGHT INTO SETTLERS WAY (N2), ALONG N2 TO EAST LONDON AND RETURN ALONG THE SAME ROUTE. 04 SUBURBAN BLISS - WYNBERG _____ FROM SUBURBAN BLISS TAXI RANK RIGHT ONTO DELFT MAIN ROAD, WHICH BECOMES SYMPHONY WAY, RIGHT INTO LANSDOWNE ROAD AROUND WETTON CIRCLE INTO WETTON ROAD, LEFT INTO MOROM ROAD, LEFT INTO THOMAS ROAD TO WYNBERG TAXI RANK AND RETURN ALONG THE SAME ROUTE. Q5 SUBURBAN BLISS - CLAREMONT _____ FROM SUBURBAN BLISS TAXI RANK ONTO DELFT MAIN ROAD, WHICH BECOMES SYMPHONY WAY, RIGHT INTO LANSDOWNE ROAD, PROCEED ALONG LANSDOWNE ROAD, TURN RIGHT INTO JAN SMUTS DRIVE, THEN LEFT INTO TURFHALL ROAD, THEN RIGHT INTO PRINCE ARTHUR, THEN LEFT INTO LANSDOWNE, THEN RIGHT INTO FIRST AVENUE TO CLAREMONT TAXI RANK AND RETURN ALONG THE SAME ROUTE. OP.8248159. (2) NDLAZI BUHLEBENKOSI ISAAC BI ID NO 7705057110089. (3) DISTRICT: WYNBERG. POSTAL ADDRESS: 5 AMARYLUS CLOSE, MONTCLAIRE, MITCHELLS PLAIN, 7785 C/O CODETA - KHAYELITSHA CODETA KUWAIT RANK; SOLOMON, TSHUKU AVE; TRUST FUND OFFICE, SITE C; KHAYELITSHA, 7784. (4) ADDITIONAL AUTHORITY, PERMIT NO. 1789733/1 FROM NDLAZI BUHLEBENKOSI ISAAC BI (9 X PASSENGERS, DISTRICT: WYNBERG). (5) 1 X 9 PASSENGERS. (6) THE CONVEYANCE OF TAXI PASSENGERS. (7) AUTHORITY: Permit No. 1789733/1 EXISTING AUTHORITY C94 KHAYELITSHA - MITCHELLS PLAIN _____ FROM TAXI RANK IN KHAYELITSHA, LEFT INTO SPINE ROAD, RIGHT INTO SWARTKLIP ROAD, INTO LUZUKO AND DRIFTSAND, INTO SWARTKLIP ROAD, RIGHT INTO IMPERIAL ROAD TO TOWN CENTRE MITCHELLS PLAIN AND RETURN ALONG THE SAME ROUTE. E47 KUWAIT KHAYELITSHA - MITCHELLS PLAIN _____ FROM THE TAXI RANK IN KUWAIT KHAYELITSHA, RIGHT INTO SOLOMON TSHUKU DRIVE, RIGHT INTO LASNSDOWNE ROAD, RIGHT INTO MEW WAY, RIGHT INTO SPINE ROAD, RIGHT INTO A Z BERMAN ROAD, LEFT INTO IMPERIAL ROAD, LEFT INTO 1ST AVE, LEFT INTO TAXI RANK AT MITCHELLS PLAIN AND RETURN ALONG THE SAME ROUTE. E48 KUWAIT KHAYELITSHA - MITCHELLS PLAIN

_____ FROM THE TAXI RANK IN KUWAIT KHAYELITSHA, RIGHT INTO SOLOMON TSHUKU DRIVE. LEFT INTO LASNSDOWNE ROAD, LEFT INTO SWARTKLIP ROAD, RIGHT INTO HIGHLANDS ROAD, LEFT INTO A Z BERMAN ROAD, RIGHT INTO IMPERIAL ROAD, LEFT INTO 1ST AVE, LEFT INTO TAXI RANK AT MITCHELLS PLAIN AND RETURN ALONG THE SAME ROUTE. E49 SITE B KHAYELITSHA - MITCHELLS PLAIN _____ FROM TAXI RANK AT SANLAM CENTRE SITE B KHAYELITSHA, LEFT INTO SULANI DRIVE. RIGHT INTO BONGA DRIVE, LEFT INTO PAMA ROAD, LEFT INTO MONGEZI TREET, LEFT INTO BONGA DRIVE, RIGHT INTO SPINE ROAD, RIGHT INTO SWARTKLIP ROAD, LEFT INTO IMPERIAL ROAD, LEFT INTO 1ST AVE, RIGHT INTO 4TH AVE, LEFT INTO TAXI RANK AT MITCHELLS PLAIN AND RETURN ALONG THE SAME ROUTE. E50 MACASSAR KHAYELITSHA - MITCHELLS PLAIN _____ FROM TAXI RANK AT NUWAYS MACASSAR KHAYELITSHA, RIGHT INTO FUKUTHA STRAAT, RIGHT INTO WALTER SISULU ROAD, LEFT INTO STEVE BIKO ROAD, RIGHT INTO SWARTKLIP ROAD, LEFT INTO KATDORING STREET, INTO 1ST AVE, LEFT INTO 4TH AVE, LEFT INTO TAXI RANK AT MITCHELLS PLAIN AND RETURN ALONG THE SAME ROUTE. E51 TOWN TWO KHAYELITSHA - MITCHELLS PLAIN _____ FROM TAXI RANK IN TOWN TWO KHAYELITSHA, RIGHT INTO LANSDOWNE ROAD, LEFT INTO SPINE ROAD, RIGHT INTO 1ST AVE, LEFT INTO NABOOM ROAD MITCHELLS PLATN AND RETURN ALONG THE SAME ROUTE. E52 LUZUKO RANK KHAYELITSHA - MITCHELLS PLAIN FROM THE LUZUKO TAXI RANK KHAYELITSHA, RIGHT INTO SWARTKLIP ROAD, LEFT INTO SHERFIELD ROAD, INTO A Z BERMAN ROAD, RIGHT INTO 8TH AVE, LEFT INTO 1ST AVE, RIGHT INTO NABOOM ROAD MITCHELLS PLAIN AND RETURN ALONG THE SAME ROUTE. E53 HARARE KHAYELITSHA - MITCHELLS PLAIN _____ FROM TAXI RANK AT HARARE KHAYELITSHA, LEFT INTO NCUMO ROAD, LEFT INTO NTLAZANE ROAD, LEFT INTO NCUMO ROAD, RIGHT INTO BUKWAYO STREET, LEFT INTO STEVE BIKO ROAD, RIGHT INTO MEW WAY, LEFT INTO SPINE ROAD, RIGHT INTO 1ST AVE, LEFT INTO NABOOM ROAD MITCHELLS PLAIN AND RETURN ALONG THE SAME ROUTE. E54 MAKAYA KHAYELITSHA - MITCHELLS PLAIN _____ FROM TAXI RANK AT MAKAYA KHAYELITSHA, RIGHT INTO OSCAR MPETA ROAD, RIGHT INTO JOE GQABI STREET, RIGHT INTO GOVAN MBEKI STREET, LEFT INTO OSCAR MPETA ROAD, RIGHT INTO THAMBO ROAD, LEFT INTO BATANDWA NDONDO ROAD, RIGHT INTO WALTER SISULU ROAD, LEFT INTO SPINE ROAD, RIGHT INTO 1ST AVE, LEFT INTO NABOOM ROAD MITCHELLS PLAIN AND RETURN ALONG THE SAME ROUTE. ADDITIONAL AUTHORITY L80 KHAYELITSHA - WILLOWVALE _____ FROM TAXI RANK AT THE TREK GARAGE IN LANSDOWNE ROAD KHAYELITSHA, LEFT INTO MEW WAY, LEFT ONTO R300, ONTO N1 ALONG N1 TO BEAUFORT WEST, INTO DONKIN

STREET, RIGHT INTO VOORTREKKER STREET, INTO R61, ALONG R61 TO ABERDEEN, LEFT ONTO R57 TO GRAAFF REINET, THEN ALONG THE R61 TO QUEENSTOWN, COFIMVABA, TSOMO, NGQAMAKHWE, BUTTERWORTH, IDUTYWA STRAIGHT TO WILLOWVALE AND RETURN. 537 KHAYELITSHA - EAST LONDON ------FROM THE TREK GARAGE IN LANSDOWNE ROAD KHAYELITSHA, LEFT INTO MEW WAY, LEFT ONTO N2, LEFT ONTO R300, ONTO N1, ALONG N1 UNTIL BEAUFORT WEST, RIGHT TNTO R61, ALONG R61 TOWARDS GRAAFF REINETTE, TURN RIGHT TO PORT ELIZABETH, THROUGH JANSENVILLE, SOMERSET EAST, ADELAIDE, FORT BEAUFORT, MADALA, ALICE. KING WILLIAMS TOWN TO EAST LONDON AND RETURN ALONG THE SAME ROUTE. C38 KHAYELITSHA - QUEENSTOWN _____ FROM THE TAXI RANK AT THE TREK GARAGE IN LANSDOWNE ROAD KHAYELITSHA, LEFT INTO MEW WAY, LEFT ONTO R300, ONTO N1, ALONG N1 TO BEAUFORT WEST, INTO DONKIN STREET, RIGHT INTO VOORTREKKER STREET, INTO R61, ALONG R61 TO ABERDEEN, LEFT ONTO R57 TO GRAAFF REINET, THEN ALONG THE R61 TO QUEENSTOWN, RIGHT INTO ROBERTSON ROAD, RIGHT INTO CALDERWOOD STREET TO TAXI RANK IN CALDERWOOD STREET QUEENSTOWN AND RETURN ALONG THE SAME ROUTE. F55 KHAYELITSHA - KING WILLIAMSTOWN ------FROM TAXI RANK AT THE TREK GARAGE IN KHAYELITSHA, INTO LANSDOWNE ROAD, LEFT INTO MEW WAY, RIGHT ONTO N2, ALONG N2 TO KING WILLIAMSTOWN AND RETURN ALONG THE SAME ROUTE. L79 KHAYELITSHA - LADY FRERE ______ FROM TAXI RANK AT THE TREK GARAGE IN LANSDOWNE ROAD KHAYELITSHA, LEFT INTO MEW WAY, LEFT ONTO R300, ONTO N1 ALONG N1 TO BEAUFORT WEST INTO DONKIN STREET, RIGHT INTO VOORTREKKER STREET, INTO R61, ALONG R61 TO ABERDEEN, LEFT ONTO R57 TO GRAAF REINET, THEN ALONG THE R61 TO QUEENSTOWN, STRAIGHT TO LADY FRERE AND RETURN THE SAME ROUTE. E9 KHAYELITSHA - EAST LONDON _____ FROM TAXI RANK AT THE TREK GARAGE IN KHAYELITSHA, INTO LANSDOWNE ROAD, LEFT INTO MEW WAY, RIGHT ONTO N2, ALONG N2 TO KING WILLIAMSTOWN, ALONG N2 TO THE AMALINDA OFF-RAMP IN EAST LONDON, PROCEED ALONG THE OFF-RAMP TO THE STOP STREET, TURN RIGHT INTO VOORTREKKER ROAD AND PROCEED ALONG VOORTREKKER ROAD WHICH BECOMES AMALINDA MAIN ROAD TO THE FRERE HOSPITAL, TURN RIGHT INTO LENNOX ROAD AND PROCEED TO THE 4 WAY STOP AT THE ORIENTAL PLAZA, PROCEED ALONG MILNER ROAD TO THE STOP STREET, TURN RIGHT INTO ST. JOHN'S ROAD TO THE ROBOT, THEN TURN LEFT INTO NORTH WEST EXPRESS WAY, PROCEED ALONG NORTH WEST EXPRESS WAY WHICH BECOMES BUFFALO STREET, TURN INTO EAST LONDON TAXI CITY RANK AND RETURN. E98 KHAYELITSHA - UMTATA _____ FROM THE TAXI RANK AT THE TREK GARAGE IN LANSDOWNE ROAD KHAYELITSHA, LEFT INTO MEW WAY, LEFT ONTO R300, ONTO N1, ALONG N1 TO BEAUFORT WEST, INTO DONKIN STREET, RIGHT INTO VOORTREKKER STREET, INTO R61, ALONG R61 TO ABERDEEN, LEFT ONTO R57 TO GRAAFF REINET, THEN ALONG THE R61 TO OUEENSTOWN, RIGHT INTO ROBERTSON ROAD, RIGHT INTO CALDERWOOD STREET TO TAXI RANK IN CALDERWOOD STREET QUEENSTOWN, INTO R61 TO TAXI RANK IN UMTATA AND RETURN ALONG THE SAME ROUTE. 060 KHAYELITSHA - MDANTSANE _____ FROM KHAYELITSHA LEFT INTO MEW WAY, LEFT ONTO R300, RIGHT ONTO N1 ALONG Ν1 TO BEAUFORT WEST RIGHT ONTO R61 TO ABERDEEN, RIGHT ONTO R63 TO KEISKAMMAHOEK, PROCEED ALONG R352 TO TANDALA, LEFT ONTO N2 TO KING WILLIAMS TOWN, RIGHT INTO WELLINGTON STREET TO TAXI RANK IN KING WILLIAMS TOWN, MDANTSANE AND RETURN THE SAME ROUTE. 061 KHAYELITSHA - MDANTSANE _____ FROM KHAYELITSHA LEFT INTO MEW WAY, RIGHT ONTO N2, PAST SOMERSET WEST, GRABOUW, CALEDON, SWELLENDAM, RIVERSDALE, GEORGE, KNYSNA, HUMANSDORP, PORT ELIZABETH, GRAHAMSTOWN TO FISH RIVER NEAR PEDDIE AND RAY TO KING WILLIAMS TOWN MDANTSANE AND RETURN THE SAME ROUTE. E97 KHAYELITSHA - MDANTSANE ------FROM TAXI RANK AT THE TREK GARAGE IN KHAYELITSHA, INTO LANSDOWNE ROAD, LEFT INTO MEW WAY, RIGHT ONTO N2, ALONG N2 TO PORT ELIZABETH, INTO R72, ALONG R72 TO TAXI RANK IN MDANTSANE AND RETURN ALONG THE SAME ROUTE SUBJECT TO THE CONDITION THAT ON THE FORWARD JOURNEY NO PASSENGERS ARE PICKED -UP AFTER LEAVING KHAYELITSHA AND ON THE RETURN JOURNEY NO PASSENGERS ARE DROPPED-OFF BEFORE REACHING KHAYELITSHA. M51 KHAYELITSHA - MATATIELE _____ FROM TAXI RANK AT THE TREK GARAGE IN LANSDOWNE ROAD KHAYELITSHA, LEFT TNTO MEW-WAY, LEFT ONTO R300, ONTO N1 ALONG N1 TO BEAUFORT WEST, INTO DONKIN STREET, RIGHT INTO VOORTREKKER STREET, INTO R61 TO ABERDEEN, LEFT ONTO R57 TO GRAAF REINET, LEFT ONTO N10 TO MIDDELBURG, LEFT ONTO R58 TO STEYNSBURG, MOLTENO, DORDRECHT, ELLIOT, INDWE, MACLAER, MOUNT FLETCHER STRAIGHT TO MATATIELE AND RETURN THE SAME ROUTE. E20 KHAYELITSHA - TSOLO _____ FROM TAXI RANK AT THE TREK GARAGE KHAYELITSHA, INTO LANSDOWNE ROAD, LEFT INTO MEW WAY, LEFT ONTO N2, ALONG N2, LEFT ONTO R300 TOWARDS N1, ONTO N1, ALONG N1 TO RICHMOND, RIGHT ONTO R398, ALONG R398 TO MIDDELBURG, ONTO R56, ALONG R56 TO INDWE, RIGHT ONTO R396, ALONG R396 TO TAXI RANK AT TSOLO AND RETURN ALONG THE SAME ROUTE. F61 KHAYELITSHA - TELLE BRIDGE FROM TAXI RANK AT TREK GARAGE IN LANSDOWNE ROAD KHAYELITSHA, LEFT INTO MEW WAY, LEFT ONTO N2, ALONG N2 TO R300, ONTO R300 TO N1, ONTO N1 TO COLESBERG,

RIGHT ONTO R58 TO LADY GREY, RIGHT ONTO R393 TO STERKSPRUIT ONTO PALMIET ΑТ TELLE BRIDGE AND RETURN ALONG THE SAME ROUTE. KHAYELITSHA - EAST LONDON _____ FROM KHAYELITSHA, LEFT ONTO R300, ONTO N1, ALONG N1, TO BEAUFORT WEST, RIGHT INTO R61 TOWARDS GRAAF REINET, PEASTON, THROUGH JANSENVILLE, SOMERSET, BISHO, MDANTSANE, EAST LONDON AND RETURN THE SAME ROUTE. KHAYELITSHA - JOHNANNESBURG _____ FROM KHAYELITSHA INTO MEW WAY, RIGHT INTO N2 LEFT TO R300 ONTO N1 ALONG N1 TO LAINGSBURG, BEAUFORT WEST STRAIGHT INTO N1, THREE SISTER, TURN LEFT N12 VICTORIA WEST BRITSTOWN, HOPE TOWN, BLOEMHOF, KIMBERLEY, WARRENTON, HOPSTAD, VENTERSDORP, POTCHEFSTROOM, JOHANNESBURG AND RETURN. OP.8248161. (2) NGQWALA LINDIWE CYNTHIA LC ID NO 6003120707086. (3) DISTRICT: WYNBERG. POSTAL ADDRESS: H 478, MATETA STREET, KHAYELITSHA, 7784 C/O CODETA - KHAYELITSHA CODETA KUWAIT RANK; SOLOMON, TSHUKU AVE; TRUST FUND OFFICE, SITE C; KHAYELITSHA, 7784. (4) ADDITIONAL AUTHORITY, PERMIT NO. 1784180/1 FROM NGQWALA LINDIWE CYNTHIA LC (14 X PASSENGERS, DISTRICT: WYNBERG). (5) 1 X 14 PASSENGERS. (6) THE CONVEYANCE OF TAXI PASSENGERS. (7) AUTHORITY: Permit No. 1784180/1 C94 KHAYELITSHA - MITCHELLS PLAIN FROM TAXI RANK IN KHAYELITSHA, LEFT INTO SPINE ROAD, RIGHT INTO SWARTKLIP ROAD, INTO LUZUKO AND DRIFTSAND, INTO SWARTKLIP ROAD, RIGHT INTO IMPERIAL ROAD TO TOWN CENTRE MITCHELLS PLAIN AND RETURN ALONG THE SAME ROUTE. E47 KUWAIT KHAYELITSHA - MITCHELL'S PLAIN _____ FROM THE TAXI RANK IN KUWAIT KHAYELITSHA, RIGHT INTO SOLOMON TSHUKU DRIVE, RIGHT INTO LASNSDOWNE ROAD, RIGHT INTO MEW WAY, RIGHT INTO SPINE ROAD, RIGHT INTO A Z BERMAN ROAD, LEFT INTO IMPERIAL ROAD, LEFT INTO 1ST AVE, LEFT INTO TAXI RANK AT MITCHELLS PLAIN AND RETURN ALONG THE SAME ROUTE. E48 KUWAIT KHAYELITSHA - MITCHELLS PLAIN _____ FROM THE TAXI RANK IN KUWAIT KHAYELITSHA, RIGHT INTO SOLOMON TSHUKU DRIVE, LEFT INTO LASNSDOWNE ROAD, LEFT INTO SWARTKLIP ROAD, RIGHT INTO HIGHLANDS ROAD, LEFT INTO A Z BERMAN ROAD, RIGHT INTO IMPERIAL ROAD, LEFT INTO 1ST AVE, LEFT INTO TAXI RANK AT MITCHELLS PLAIN AND RETURN ALONG THE SAME ROUTE. E49 SITE B KHAYELITSHA - MITCHELLS PLAIN _____ FROM TAXI RANK AT SANLAM CENTRE SITE B KHAYELITSHA, LEFT INTO SULANI DRIVE, RIGHT INTO BONGA DRIVE, LEFT INTO PAMA ROAD, LEFT INTO MONGEZI TREET, LEFT INTO BONGA DRIVE, RIGHT INTO SPINE ROAD, RIGHT INTO SWARTKLIP ROAD, LEFT INTO IMPERIAL ROAD, LEFT INTO 1ST AVE, RIGHT INTO 4TH AVE, LEFT INTO TAXI RANK AT MITCHELLS PLAIN AND RETURN ALONG THE SAME ROUTE. E50 MACASSAR KHAYELITSHA - MITCHELLS PLAIN _____ FROM TAXI RANK AT NUWAYS MACASSAR KHAYELITSHA, RIGHT INTO FUKUTHA STRAAT, RIGHT INTO WALTER SISULU ROAD, LEFT INTO STEVE BIKO ROAD, RIGHT INTO

SWARTKLIP ROAD, LEFT INTO KATDORING STREET, INTO 1ST AVE, LEFT INTO 4TH AVE, LEFT INTO TAXI RANK AT MITCHELLS PLAIN AND RETURN ALONG THE SAME ROUTE. ABOVE ROUTES ARE SUBJECT TO THE FOLLOWING CONDITIONS: A. THAT NO PASSENGERS ARE PICKED UP AT ANY OTHER TAXI RANK. B. THE VEHICLE MUST BE REGISTERED IN THE NAME OF HE LICENCE HOLDER. C. THE HOLDER OF THIS LICENCE IS PROHIBITED FROM ENTERING INTO ANY AGREEMENT WHEREBY ANOTHER PARTY IS PERMITTED TO UNDERTAKE ROAD TRANSPORTATION FOR OWN GAIN UNDER AUTHORITY OF THIS LICENCE. D. THE COMPLETE ROUTE MUST BE TRAVERSED AND NOT ONLY A PORTION OF IT. E. THE AUTHORITY IS REVIEWABLE AT ANY TIME. F. OPERATOR TO ADHERE TO THE CODE OF CONDUCT PRESCRIBED BY THE PROVINCAL REGISTRAR FOR MINIBUS TAXI OPERATORS LOCAL AUTHORITY REQUIREMENTS: THE AUTHORISED VEHICLE, WHILST IN A PUBLIC TRANSPORT FACILITY, INCLUDING Α HOLDING AREA THAT IS PROVIDED FOR IT BY THE CITY OF CAPE TOWN, IS OPERATED IN ACCORDANCE WITH ANY MANAGEMENT PROCEDURES, AND/OR REGULATIONS THAT THE CITY HAS PUT IN PLACE AT THAT FACILITY. THE LICENCE HOLDER REMAINING A REGISTERED MEMBER OF THE TAXI ASSOCIATION OF WHICH HE OR SHE WAS A MEMBER AT THE DATE OF THE APPLICATION FOR THIS LICENCE. IN THE EVENT OF THE APPLICANT LEAVING HIS/HER ASSOCIATION OF WHICH HE/SHE WAS A MEMBER AT THE TIME OF GRANTING OF THIS OPERATING LICENCE, THE APPLICANT SHALL FOREFEIT HIS/HER OPERATING LICENCE. ADDITIONAL ROUTES ------L80.KHAYELITSHA - WILLOWVALE _____ FROM TAXI RANK AT THE TREK GARAGE IN LANSDOWNE ROAD KHAYELITSHA, LEFT TNTO MEW WAY, LEFT ONTO R300, ONTO N1 ALONG N1 TO BEAUFORT WEST, INTO DONKIN STREET, RIGHT INTO VOORTREKKER STREET, INTO R61, ALONG R61 TO ABERDEEN, LEFT ONTO R57 TO GRAAFF REINET, THEN ALONG THE R61 TO QUEENSTOWN, COFIMVABA, TSOMO, NGQAMAKHWE, BUTTERWORTH, IDUTYWA STRAIGHT TO WILLOWVALE AND RETURN. 537.KHAYELITSHA - EAST LONDON _____ FROM THE TREK GARAGE IN LANSDOWNE ROAD KHAYELITSHA, LEFT INTO MEW WAY, LEFT ONTO N2, LEFT ONTO R300, ONTO N1, ALONG N1 UNTIL BEAUFORT WEST, RIGHT INTO R61, ALONG R61 TOWARDS GRAAFF REINETTE, TURN RIGHT TO PORT ELIZABETH, THROUGH JANSENVILLE, SOMERSET EAST, ADELAIDE, FORT BEAUFORT, MADALA, ALICE. KING WILLIAMS TOWN TO EAST LONDON AND RETURN ALONG THE SAME ROUTE. C38.KHAYELITSHA - QUEENSTOWN _____ FROM THE TAXI RANK AT THE TREK GARAGE IN LANSDOWNE ROAD KHAYELITSHA, LEFT

INTO MEW WAY, LEFT ONTO R300, ONTO N1, ALONG N1 TO BEAUFORT WEST, INTO DONKIN STREET, RIGHT INTO VOORTREKKER STREET, INTO R61, ALONG R61 TO

ABERDEEN, LEFT ONTO R57 TO GRAAFF REINET, THEN ALONG THE R61 TO QUEENSTOWN, RIGHT INTO ROBERTSON ROAD, RIGHT INTO CALDERWOOD STREET TO TAXI RANK IN CALDERWOOD STREET QUEENSTOWN AND RETURN ALONG THE SAME ROUTE. F55.KHAYELITSHA - KING WILLIAMSTOWN FROM TAXI RANK AT THE TREK GARAGE IN KHAYELITSHA, INTO LANSDOWNE ROAD, LEFT INTO MEW WAY, RIGHT ONTO N2, ALONG N2 TO KING WILLIAMSTOWN AND RETURN ALONG THE SAME ROUTE. L79.KHAYELITSHA - LADY FRERE _____ FROM TAXI RANK AT THE TREK GARAGE IN LANSDOWNE ROAD KHAYELITSHA, LEFT INTO MEW WAY, LEFT ONTO R300, ONTO N1 ALONG N1 TO BEAUFORT WEST INTO DONKIN STREET, RIGHT INTO VOORTREKKER STREET, INTO R61, ALONG R61 TO ABERDEEN, LEFT ONTO R57 TO GRAAF REINET, THEN ALONG THE R61 TO QUEENSTOWN, STRAIGHT TO LADY FRERE AND RETURN THE SAME ROUTE. E9.KHAYELITSHA - EAST LONDON ------FROM TAXI RANK AT THE TREK GARAGE IN KHAYELITSHA, INTO LANSDOWNE ROAD, LEFT INTO MEW WAY, RIGHT ONTO N2, ALONG N2 TO KING WILLIAMSTOWN, ALONG N2 TO THE AMALINDA OFF-RAMP IN EAST LONDON, PROCEED ALONG THE OFF-RAMP TO THE STOP STREET, TURN RIGHT INTO VOORTREKKER ROAD AND PROCEED ALONG VOORTREKKER ROAD WHICH BECOMES AMALINDA MAIN ROAD TO THE FRERE HOSPITAL, TURN RIGHT INTO LENNOX ROAD AND PROCEED TO THE 4 WAY STOP AT THE ORIENTAL PLAZA, PROCEED ALONG MILNER ROAD TO THE STOP STREET, TURN RIGHT INTO ST. JOHN'S ROAD TO THE ROBOT, THEN TURN LEFT INTO NORTH WEST EXPRESS WAY, PROCEED ALONG NORTH WEST EXPRESS WAY WHICH BECOMES BUFFALO STREET, TURN INTO EAST LONDON TAXI CITY RANK AND RETURN. E98.KHAYELITSHA - UMTATA _____ FROM THE TAXI RANK AT THE TREK GARAGE IN LANSDOWNE ROAD KHAYELITSHA, LEFT INTO MEW WAY, LEFT ONTO R300, ONTO N1, ALONG N1 TO BEAUFORT WEST, INTO DONKIN STREET, RIGHT INTO VOORTREKKER STREET, INTO R61, ALONG R61 TO ABERDEEN, LEFT ONTO R57 TO GRAAFF REINET, THEN ALONG THE R61 TO QUEENSTOWN, RIGHT INTO ROBERTSON ROAD, RIGHT INTO CALDERWOOD STREET TO TAXI RANK IN CALDERWOOD STREET QUEENSTOWN, INTO R61 TO TAXI RANK IN UMTATA AND RETURN ALONG THE SAME ROUTE. 060.KHAYELITSHA - MDANTSANE _____ FROM KHAYELITSHA LEFT INTO MEW WAY, LEFT ONTO R300, RIGHT ONTO N1 ALONG N1 TO BEAUFORT WEST RIGHT ONTO R61 TO ABERDEEN, RIGHT ONTO R63 TO KEISKAMMAHOEK, PROCEED ALONG R352 TO TANDALA, LEFT ONTO N2 TO KING WILLIAMS TOWN, RIGHT INTO WELLINGTON STREET TO TAXI RANK IN KING WILLIAMS TOWN, MDANTSANE AND RETURN THE SAME ROUTE. 061.KHAYELITSHA - MDANTSANE _____ FROM KHAYELITSHA LEFT INTO MEW WAY, RIGHT ONTO N2, PAST SOMERSET WEST,

GRABOUW, CALEDON, SWELLENDAM, RIVERSDALE, GEORGE, KNYSNA, HUMANSDORP, PORT ELIZABETH, GRAHAMSTOWN TO FISH RIVER NEAR PEDDIE AND RAY TO KING WILLIAMS TOWN MDANTSANE AND RETURN THE SAME ROUTE. E97.KHAYELITSHA - MDANTSANE _____ FROM TAXI RANK AT THE TREK GARAGE IN KHAYELITSHA, INTO LANSDOWNE ROAD, LEFT INTO MEW WAY, RIGHT ONTO N2, ALONG N2 TO PORT ELIZABETH, INTO R72, ALONG R72 TO TAXI RANK IN MDANTSANE AND RETURN ALONG THE SAME ROUTE SUBJECT TO THE CONDITION THAT ON THE FORWARD JOURNEY NO PASSENGERS ARE PICKED -UP AFTER LEAVING KHAYELITSHA AND ON THE RETURN JOURNEY NO PASSENGERS ARE DROPPED-OFF BEFORE REACHING KHAYELITSHA. M51.KHAYELITSHA - MATATIELE ------FROM TAXI RANK AT THE TREK GARAGE IN LANSDOWNE ROAD KHAYELITSHA, LEFT TNTO MEW-WAY, LEFT ONTO R300, ONTO N1 ALONG N1 TO BEAUFORT WEST, INTO DONKIN STREET, RIGHT INTO VOORTREKKER STREET, INTO R61 TO ABERDEEN, LEFT ONTO R57 TO GRAAF REINET, LEFT ONTO N10 TO MIDDELBURG, LEFT ONTO R58 TO STEYNSBURG, MOLTENO, DORDRECHT, ELLIOT, INDWE, MACLAER, MOUNT FLETCHER STRAIGHT TO MATATIELE AND RETURN THE SAME ROUTE. E20.KHAYELITSHA - TSOLO -------FROM TAXI RANK AT THE TREK GARAGE KHAYELITSHA, INTO LANSDOWNE ROAD, LEFT INTO MEW WAY, LEFT ONTO N2, ALONG N2, LEFT ONTO R300 TOWARDS N1, ONTO N1, ALONG N1 TO RICHMOND, RIGHT ONTO R398, ALONG R398 TO MIDDELBURG, ONTO R56, ALONG R56 TO INDWE, RIGHT ONTO R396, ALONG R396 TO TAXI RANK AT TSOLO AND RETURN ALONG THE SAME ROUTE. F61.KHAYELITSHA - TELLE BRIDGE _____ FROM TAXI RANK AT TREK GARAGE IN LANSDOWNE ROAD KHAYELITSHA, LEFT INTO MEW WAY, LEFT ONTO N2, ALONG N2 TO R300, ONTO R300 TO N1, ONTO N1 TO COLESBERG, RIGHT ONTO R58 TO LADY GREY, RIGHT ONTO R393 TO STERKSPRUIT ONTO PALMIET AΤ TELLE BRIDGE AND RETURN ALONG THE SAME ROUTE. KHAYELITSHA - EAST LONDON _____ FROM KHAYELITSHA, LEFT ONTO R300, ONTO N1, ALONG N1, TO BEAUFORT WEST, RIGHT INTO R61 TOWARDS GRAAF REINET, PEASTON, THROUGH JANSENVILLE, SOMERSET, BISHO, MDANTSANE, EAST LONDON AND RETURN THE SAME ROUTE. KHAYELITSHA - JOHNANNESBURG ------FROM KHAYELITSHA INTO MEW WAY, RIGHT INTO N2 LEFT TO R300 ONTO N1 ALONG Ν1 TO LAINGSBURG, BEAUFORT WEST STRAIGHT INTO N1, THREE SISTER, TURN LEFT N12 VICTORIA WEST BRITSTOWN, HOPE TOWN, BLOEMHOF, KIMBERLEY, WARRENTON, HOPSTAD, VENTERSDORP, POTCHEFSTROOM, JOHANNESBURG AND RETURN. OP.8248162. (2) MRWATA SINTU JOSEPH SJ ID NO 5206235682083. (3) DISTRICT: WYNBERG. POSTAL ADDRESS: NY64 NO.169, SECTION 2, GUGULETU, 7750 C/O

CODETA - KHAYELITSHA CODETA KUWAIT RANK; SOLOMON, TSHUKU AVE; TRUST FUND

OFFICE, SITE C; KHAYELITSHA, 7784. (4) ADDITIONAL AUHTORITY, PERMIT NO. 1572144/4 FROM MRWATA SINTU JOSEPH SJ (13 X PASSENGERS, DISTRICT: WYNBERG). (5) 1 X 13 PASSENGERS. (6) THE CONVEYANCE OF TAXI PASSENGERS. (7) AUTHORITY: Permit No. 1572144/4 E79 KUWAIT - HARARE _____ FROM TAXI RANK IN SITE C, KUWAIT, LEFT INTO SOLOMON TSHUKU STREET, LEFT INTO MAPHONGWANA AVENUE, RIGHT INTO LANSDOWNE ROAD, INTO LUZUKO AND DRIFTSAND, INTO OLD FUARE ROAD, BACK INTO LANSDOWNE ROAD, RIGHT INTO MEW WAY, LEFT INTO PAMA ROAD, RIGHT INTO KUSANA ROAD, RIGHT INTO MAKABENI ROAD, LEFT INTO SPINE ROAD, LEFT INTO NTLAZANE ROAD, RIGHT INTO STEVE BIKO ROAD, LEFT INTO BUKWAYO ROAD, RIGHT INTO NCUMO ROAD, RIGHT INTO FUNZA STREET, INTO KUYASA INTO WALTER SISULU ROAD, INTO MAKAYA OSCAR MPETHA, INTO TAMBO ROAD, INTO BATANDWA NDONDO ROAD TO HARARE AND RETURN ALONG THE SAME ROUTE. E80 KUWAIT - MAKAZA _____ FROM TAXI RANK IN SITE C, KUWAIT LEFT INTO SOLOMON TSHUKU STREET, LEFT INTO MAPHONGWANA AVENUE, RIGHT INTO LANSDOWNE ROAD, INTO LUZUKO AND DRIFTSAND, INTO OLD FAURE ROAD, BACK INTO LANSDOWNE ROAD, RIGHT INTO MEW WAY, LEFT INTO PAMA ROAD, RIGHT INTO KUSANA ROAD, RIGHT INTO MAKABENI ROAD, LEFT INTO SPINE ROAD, INTO LWANDLE DRIVE, INTO ALBERTINA SISULU, INTO MONGEZI ROAD, INTO LAWULO, RIGHT INTO LANSDOWNE ROAD, INTO TUTU AVENUE, RIGHT INTO LINDELA ROAD TO MAKAZA AND RETURN ALONG THE SAME ROUTE. E81 KUWAIT - MACASSAR ------FROM TAXI RANK IN SITE C KUWAIT, RIGHT INTO SOLOMON TSHUKU STREET, LEFT INTO LANSDOWNE ROAD, RIGHT INTO MEW WAY, LEFT INTO PAMA ROAD, LEFT INTO BONGA DRIVE (M45), INTO SULANI DRIVE, INTO NYATHI AVENUE, INTO LANSDOWNE ROAD, RIGHT INTO FUKUTHA ROAD, INTO CEKECHA ROAD TO MACASSAR AND RETURN ALONG THE SAME ROUTE. E51 TOWN TWO KHAYELITSHA - MITCHELL'S PLAIN _____ FROM TAXI RANK IN TOWN TWO, KHAYELITSHA, RIGHT INTO LANSDOWNE ROAD, LEFT INTO SPINE ROAD, RIGHT INTO 1ST AVENUE, LEFT INTO NABOOM ROAD, MITCHELL'S PLAIN AND RETURN ALONG THE SAME ROUTE. E52 LUZUKO RANK KHAYELITSHA - MITCHELL'S PLAIN _____ FROM THE LUZUKO TAXI RANK, KHAYELITSHA, RIGHT INTO SWARTKLIP ROAD, LEFT INTO SHEFFIELD ROAD, INTO A Z BERMAN ROAD, RIGHT INTO 8TH AVENUE, LEFT INTO 1ST AVENUE, RIGHT INTO NABOOM ROAD, MITCHELL'S PLAIN AND RETURN ALONG THE SAME ROUTE. E53 HARARE KHAYELITSHA - MITCHELL'S PLAIN _____ FROM TAXI RANK AT HARARE KHAYELITSHA, LEFT INTO NCUMO ROAD, LEFT INTO NTLAZANE ROAD, LEFT INTO NCUMO ROAD, RIGHT INTO BUKWAYO STREET, LEFT INTO STEVE BIKO ROAD, RIGHT INTO MEW WAY, LEFT INTO SPINE ROAD, RIGHT INTO 1ST AVENUE, LEFT INTO NABOOM ROAD, MITCHELL'S PLAIN AND RETURN ALONG THE SAME ROUTE. E54 MAKAYA KHAYELITSHA - MITCHELL'S PLAIN -----FROM TAXI RANK AT MAKAYA KHAYELITSHA, RIGHT INTO OSCAR MPETA ROAD, RIGHT

INTO JOE GQABI STREET, RIGHT INTO GOVAN MBEKI STREET, LEFT INTO OSCAR MPETA ROAD, RIGHT INTO THAMBO ROAD, LEFT INTO BATANDWA NDONDO ROAD, RIGHT INTO WALTER SISULU ROAD, LEFT INTO SPINE ROAD, RIGHT INTO 1ST AVENUE, LEFT INTO NABOOM ROAD, MITCHELL'S PLAIN AND RETURN ALONG THE SAME ROUTE. ADDITIONAL AUTHORITY _____ L80 KHAYELITSHA - WILLOWVALE FROM TAXI RANK AT THE TREK GARAGE IN LANSDOWNE ROAD KHAYELITSHA, LEFT INTO MEW WAY, LEFT ONTO R300, ONTO N1 ALONG N1 TO BEAUFORT WEST, INTO DONKIN STREET, RIGHT INTO VOORTREKKER STREET, INTO R61, ALONG R61 TO ABERDEEN, LEFT ONTO R57 TO GRAAFF REINET, THEN ALONG THE R61 TO QUEENSTOWN, COFIMVABA, TSOMO, NGQAMAKHWE, BUTTERWORTH, IDUTYWA STRAIGHT TO WILLOWVALE AND RETURN. 537 KHAYELITSHA - EAST LONDON -------FROM THE TREK GARAGE IN LANSDOWNE ROAD KHAYELITSHA, LEFT INTO MEW WAY, LEFT ONTO N2, LEFT ONTO R300, ONTO N1, ALONG N1 UNTIL BEAUFORT WEST, RIGHT INTO R61, ALONG R61 TOWARDS GRAAFF REINETTE, TURN RIGHT TO PORT ELIZABETH, THROUGH JANSENVILLE, SOMERSET EAST, ADELAIDE, FORT BEAUFORT, MADALA, ALICE, KING WILLIAMS TOWN TO EAST LONDON AND RETURN ALONG THE SAME ROUTE. C38 KHAYELITSHA - QUEENSTOWN _____ FROM THE TAXI RANK AT THE TREK GARAGE IN LANSDOWNE ROAD KHAYELITSHA, LEFT INTO MEW WAY, LEFT ONTO R300, ONTO N1, ALONG N1 TO BEAUFORT WEST, INTO DONKIN STREET, RIGHT INTO VOORTREKKER STREET, INTO R61, ALONG R61 TO ABERDEEN, LEFT ONTO R57 TO GRAAFF REINET, THEN ALONG THE R61 TO QUEENSTOWN, RIGHT INTO ROBERTSON ROAD, RIGHT INTO CALDERWOOD STREET TO TAXI RANK IN CALDERWOOD STREET QUEENSTOWN AND RETURN ALONG THE SAME ROUTE. F55 KHAYELITSHA - KING WILLIAMSTOWN _____ FROM TAXI RANK AT THE TREK GARAGE IN KHAYELITSHA, INTO LANSDOWNE ROAD, LEFT INTO MEW WAY, RIGHT ONTO N2, ALONG N2 TO KING WILLIAMSTOWN AND RETURN ALONG THE SAME ROUTE. L79 KHAYELITSHA - LADY FRERE _____ FROM TAXI RANK AT THE TREK GARAGE IN LANSDOWNE ROAD KHAYELITSHA, LEFT INTO MEW WAY, LEFT ONTO R300, ONTO N1 ALONG N1 TO BEAUFORT WEST INTO DONKIN STREET, RIGHT INTO VOORTREKKER STREET, INTO R61, ALONG R61 TO ABERDEEN, LEFT ONTO R57 TO GRAAF REINET, THEN ALONG THE R61 TO QUEENSTOWN, STRAIGHT TO LADY FRERE AND RETURN THE SAME ROUTE. E9 KHAYELITSHA - EAST LONDON _____ FROM TAXI RANK AT THE TREK GARAGE IN KHAYELITSHA, INTO LANSDOWNE ROAD, LEFT INTO MEW WAY, RIGHT ONTO N2, ALONG N2 TO KING WILLIAMSTOWN, ALONG N2 TO THE

AMALINDA OFF-RAMP IN EAST LONDON, PROCEED ALONG THE OFF-RAMP TO THE STOP STREET, TURN RIGHT INTO VOORTREKKER ROAD AND PROCEED ALONG VOORTREKKER ROAD WHICH BECOMES AMALINDA MAIN ROAD TO THE FRERE HOSPITAL, TURN RIGHT INTO LENNOX ROAD AND PROCEED TO THE 4 WAY STOP AT THE ORIENTAL PLAZA, PROCEED ALONG MILNER ROAD TO THE STOP STREET, TURN RIGHT INTO ST. JOHN'S ROAD TO THE ROBOT, THEN TURN LEFT INTO NORTH WEST EXPRESS WAY, PROCEED ALONG NORTH WEST EXPRESS WAY WHICH BECOMES BUFFALO STREET, TURN INTO EAST LONDON TAXI CITY RANK AND RETURN. E98 KHAYELITSHA - UMTATA _____ FROM THE TAXI RANK AT THE TREK GARAGE IN LANSDOWNE ROAD KHAYELITSHA, LEFT INTO MEW WAY, LEFT ONTO R300, ONTO N1, ALONG N1 TO BEAUFORT WEST, INTO DONKIN STREET, RIGHT INTO VOORTREKKER STREET, INTO R61, ALONG R61 TO ABERDEEN, LEFT ONTO R57 TO GRAAFF REINET, THEN ALONG THE R61 TO QUEENSTOWN, RIGHT INTO ROBERTSON ROAD, RIGHT INTO CALDERWOOD STREET TO TAXI RANK IN CALDERWOOD STREET QUEENSTOWN, INTO R61 TO TAXI RANK IN UMTATA AND RETURN ALONG THE SAME ROUTE. 060 KHAYELITSHA - MDANTSANE _____ FROM KHAYELITSHA LEFT INTO MEW WAY, LEFT ONTO R300, RIGHT ONTO N1 ALONG Ν1 TO BEAUFORT WEST RIGHT ONTO R61 TO ABERDEEN, RIGHT ONTO R63 TO KEISKAMMAHOEK, PROCEED ALONG R352 TO TANDALA, LEFT ONTO N2 TO KING WILLIAMS TOWN, RIGHT INTO WELLINGTON STREET TO TAXI RANK IN KING WILLIAMS TOWN, MDANTSANE AND RETURN THE SAME ROUTE. 061 KHAYELITSHA - MDANTSANE ------FROM KHAYELITSHA LEFT INTO MEW WAY, RIGHT ONTO N2, PAST SOMERSET WEST, GRABOUW, CALEDON, SWELLENDAM, RIVERSDALE, GEORGE, KNYSNA, HUMANSDORP, PORT ELIZABETH, GRAHAMSTOWN TO FISH RIVER NEAR PEDDIE AND RAY TO KING WILLIAMS TOWN MDANTSANE AND RETURN THE SAME ROUTE. E97 KHAYELITSHA - MDANTSANE ------FROM TAXI RANK AT THE TREK GARAGE IN KHAYELITSHA, INTO LANSDOWNE ROAD, LEFT INTO MEW WAY, RIGHT ONTO N2, ALONG N2 TO PORT ELIZABETH, INTO R72, ALONG R72 TO TAXI RANK IN MDANTSANE AND RETURN ALONG THE SAME ROUTE SUBJECT TO THE CONDITION THAT ON THE FORWARD JOURNEY NO PASSENGERS ARE PICKED -UP AFTER LEAVING KHAYELITSHA AND ON THE RETURN JOURNEY NO PASSENGERS ARE DROPPED-OFF BEFORE REACHING KHAYELITSHA. M51 KHAYELITSHA - MATATIELE _____ FROM TAXI RANK AT THE TREK GARAGE IN LANSDOWNE ROAD KHAYELITSHA, LEFT INTO MEW-WAY, LEFT ONTO R300, ONTO N1 ALONG N1 TO BEAUFORT WEST, INTO DONKIN STREET, RIGHT INTO VOORTREKKER STREET, INTO R61 TO ABERDEEN, LEFT ONTO R57 TO GRAAF REINET, LEFT ONTO N10 TO MIDDELBURG, LEFT ONTO R58 TO STEYNSBURG, MOLTENO, DORDRECHT, ELLIOT, INDWE, MACLAER, MOUNT FLETCHER STRAIGHT TO MATATIELE AND RETURN THE SAME ROUTE. E20 KHAYELITSHA - TSOLO ------

FROM TAXI RANK AT THE TREK GARAGE KHAYELITSHA, INTO LANSDOWNE ROAD, LEFT INTO MEW WAY, LEFT ONTO N2, ALONG N2, LEFT ONTO R300 TOWARDS N1, ONTO N1, ALONG N1 TO RICHMOND, RIGHT ONTO R398, ALONG R398 TO MIDDELBURG, ONTO R56, ALONG R56 TO INDWE, RIGHT ONTO R396, ALONG R396 TO TAXI RANK AT TSOLO AND RETURN ALONG THE SAME ROUTE. F61 KHAYELITSHA - TELLE BRIDGE _____ FROM TAXI RANK AT TREK GARAGE IN LANSDOWNE ROAD KHAYELITSHA, LEFT INTO MEW WAY, LEFT ONTO N2, ALONG N2 TO R300, ONTO R300 TO N1, ONTO N1 TO COLESBERG, RIGHT ONTO R58 TO LADY GREY, RIGHT ONTO R393 TO STERKSPRUIT ONTO PALMIET ΑT TELLE BRIDGE AND RETURN ALONG THE SAME ROUTE. KHAYELITSHA - EAST LONDON _____ FROM KHAYELITSHA, LEFT ONTO R300, ONTO N1, ALONG N1, TO BEAUFORT WEST, RIGHT INTO R61 TOWARDS GRAAF REINET, PEASTON, THROUGH JANSENVILLE, SOMERSET, BISHO, MDANTSANE, EAST LONDON AND RETURN THE SAME ROUTE. KHAYELITSHA - JOHNANNESBURG _____ FROM KHAYELITSHA INTO MEW WAY, RIGHT INTO N2 LEFT TO R300 ONTO N1 ALONG Ν1 TO LAINGSBURG, BEAUFORT WEST STRAIGHT INTO N1, THREE SISTER, TURN LEFT N12 VICTORIA WEST BRITSTOWN, HOPE TOWN, BLOEMHOF, KIMBERLEY, WARRENTON, HOPSTAD, VENTERSDORP, POTCHEFSTROOM, JOHANNESBURG AND RETURN. OP.8248163. (2) BUSHULA ST ST ID NO 5911150740085. (3) DISTRICT: WYNBERG. POSTAL ADDRESS: C86 MZALI CESCENT, KHAYELITSHA, KHAYELITSHA, 7784 C/O CODETA - KHAYELITSHA CODETA KUWAIT RANK; SOLOMON, TSHUKU AVE; TRUST FUND OFFICE, SITE C; KHAYELITSHA, 7784. (4) ADDITIONAL AUTHORITY, PERMIT NO. 1712920/2 FROM BUSHULA ST ST (13 X PASSENGERS, DISTRICT: WYNBERG). (5) 1 X 13 PASSENGERS. (6) THE CONVEYANCE OF TAXI PASSENGERS. (7) AUTHORITY: Permit No. 1712920/2 EXISTING AUTHORITY C94 KHAYELITSHA - MITCHELL'S PLAIN FROM TAXI RANK IN KHAYELITSHA, LEFT INTO SPINE ROAD, RIGHT INTO SWARTKLIP ROAD, INTO LUZUKO AND DRIFTSAND, INTO SWARTKLIP ROAD, RIGHT INTO IMPERIAL ROAD TO TOWN CENTRE, MITCHELL'S PLAIN AND RETURN ALONG THE SAME ROUTE. E47 KUWAIT KHAYELITSHA - MITCHELL'S PLAIN _____ FROM THE TAXI RANK IN KUWAIT KHAYELITSHA, RIGHT INTO SOLOMON TSHUKU DRIVE, RIGHT INTO LANSDOWNE ROAD, RIGHT INTO MEW WAY, RIGHT INTO SPINE ROAD, RIGHT INTO A Z BERMAN ROAD, LEFT INTO IMPERIAL ROAD, LEFT INTO 1ST AVENUE, LEFT INTO TAXI RANK AT MITCHELL'S PLAIN AND RETURN ALONG THE SAME ROUTE. E48 KUWAIT KHAYELITSHA - MITCHELL'S PLAIN _____ FROM THE TAXI RANK IN KUWAIT KHAYELITSHA, RIGHT INTO SOLOMON TSHUKU DRIVE, LEFT INTO LANSDOWNE ROAD, LEFT INTO SWARTKLIP ROAD, RIGHT INTO HIGHLANDS ROAD, LEFT INTO A Z BERMAN ROAD, RIGHT INTO IMPERIAL ROAD, LEFT INTO 1ST AVENUE, LEFT INTO TAXI RANK AT MITCHELL'S PLAIN AND RETURN ALONG THE SAME ROUTE. E49 SITE B KHAYELITSHA - MITCHELL'S PLAIN

_____ FROM TAXI RANK AT SANLAM CENTRE, SITE B, KHAYELITSHA, LEFT INTO SULANI DRIVE, RIGHT INTO BONGA DRIVE, LEFT INTO PAMA ROAD, LEFT INTO MONGEZI STREET, LEFT INTO BONGA DRIVE, RIGHT INTO SPINE ROAD, RIGHT INTO SWARTKLIP ROAD, LEFT INTO IMPERIAL ROAD LEFT INTO 1ST AVENUE, RIGHT INTO 4TH AVENUE, LEFT INTO TAXI RANK AT MITCHELL'S PLAIN AND RETURN ALONG THE SAME ROUTE. E50 MACASSAR KHAYELITSHA - MITCHELLL'S PLAIN _____ FROM TAXI RANK AT NUWAYS MACASSAR, KHAYELITSHA, RIGHT INTO FUKUTHA STREET, RIGHT INTO WALTER SISULU ROAD, LEFT INTO STEVE BIKO ROAD, RIGHT INTO SWARTKLIP ROAD, LEFT INTO KATDORING STREET, INTO 1ST AVENUE, LEFT INTO 4TH AVENUE, LEFT INTO TAXI RANK AT MITCHELL'S PLAIN AND RETURN ALONG THE SAME ROUTE. ADDITIONAL AUTHORITY _____ L80 KHAYELITSHA - WILLOWVALE FROM TAXI RANK AT THE TREK GARAGE IN LANSDOWNE ROAD KHAYELITSHA, LEFT INTO MEW WAY, LEFT ONTO R300, ONTO N1 ALONG N1 TO BEAUFORT WEST, INTO DONKIN STREET, RIGHT INTO VOORTREKKER STREET, INTO R61, ALONG R61 TO ABERDEEN, LEFT ONTO R57 TO GRAAFF REINET, THEN ALONG THE R61 TO QUEENSTOWN, COFIMVABA, TSOMO, NGQAMAKHWE, BUTTERWORTH, IDUTYWA STRAIGHT TO WILLOWVALE AND RETURN. 537 KHAYELITSHA - EAST LONDON FROM THE TREK GARAGE IN LANSDOWNE ROAD KHAYELITSHA, LEFT INTO MEW WAY, LEFT ONTO N2, LEFT ONTO R300, ONTO N1, ALONG N1 UNTIL BEAUFORT WEST, RIGHT INTO R61, ALONG R61 TOWARDS GRAAFF REINETTE, TURN RIGHT TO PORT ELIZABETH, THROUGH JANSENVILLE, SOMERSET EAST, ADELAIDE, FORT BEAUFORT, MADALA, ALICE, KING WILLIAMS TOWN TO EAST LONDON AND RETURN ALONG THE SAME ROUTE. C38 KHAYELITSHA - QUEENSTOWN _____ FROM THE TAXI RANK AT THE TREK GARAGE IN LANSDOWNE ROAD KHAYELITSHA, LEFT INTO MEW WAY, LEFT ONTO R300, ONTO N1, ALONG N1 TO BEAUFORT WEST, INTO DONKIN STREET, RIGHT INTO VOORTREKKER STREET, INTO R61, ALONG R61 TO ABERDEEN, LEFT ONTO R57 TO GRAAFF REINET, THEN ALONG THE R61 TO QUEENSTOWN, RIGHT INTO ROBERTSON ROAD, RIGHT INTO CALDERWOOD STREET TO TAXI RANK IN CALDERWOOD STREET QUEENSTOWN AND RETURN ALONG THE SAME ROUTE. F55 KHAYELITSHA - KING WILLIAMSTOWN _____ FROM TAXI RANK AT THE TREK GARAGE IN KHAYELITSHA, INTO LANSDOWNE ROAD, LEFT INTO MEW WAY, RIGHT ONTO N2, ALONG N2 TO KING WILLIAMSTOWN AND RETURN ALONG THE SAME ROUTE. L79 KHAYELITSHA - LADY FRERE _____ FROM TAXI RANK AT THE TREK GARAGE IN LANSDOWNE ROAD KHAYELITSHA, LEFT INTO

MEW WAY, LEFT ONTO R300, ONTO N1 ALONG N1 TO BEAUFORT WEST INTO DONKIN STREET, RIGHT INTO VOORTREKKER STREET, INTO R61, ALONG R61 TO ABERDEEN, LEFT ONTO R57 TO GRAAF REINET, THEN ALONG THE R61 TO QUEENSTOWN, STRAIGHT TO LADY FRERE AND RETURN THE SAME ROUTE. E9 KHAYELITSHA - EAST LONDON _____ FROM TAXI RANK AT THE TREK GARAGE IN KHAYELITSHA, INTO LANSDOWNE ROAD, LEFT INTO MEW WAY, RIGHT ONTO N2, ALONG N2 TO KING WILLIAMSTOWN, ALONG N2 TO THE AMALINDA OFF-RAMP IN EAST LONDON, PROCEED ALONG THE OFF-RAMP TO THE STOP STREET, TURN RIGHT INTO VOORTREKKER ROAD AND PROCEED ALONG VOORTREKKER ROAD WHICH BECOMES AMALINDA MAIN ROAD TO THE FRERE HOSPITAL, TURN RIGHT INTO LENNOX ROAD AND PROCEED TO THE 4 WAY STOP AT THE ORIENTAL PLAZA, PROCEED ALONG MILNER ROAD TO THE STOP STREET, TURN RIGHT INTO ST. JOHN'S ROAD TO THE ROBOT, THEN TURN LEFT INTO NORTH WEST EXPRESS WAY, PROCEED ALONG NORTH WEST EXPRESS WAY WHICH BECOMES BUFFALO STREET, TURN INTO EAST LONDON TAXI CITY RANK AND RETURN. E98 KHAYELITSHA - UMTATA _____ FROM THE TAXI RANK AT THE TREK GARAGE IN LANSDOWNE ROAD KHAYELITSHA, LEFT INTO MEW WAY, LEFT ONTO R300, ONTO N1, ALONG N1 TO BEAUFORT WEST, INTO DONKIN STREET, RIGHT INTO VOORTREKKER STREET, INTO R61, ALONG R61 TO ABERDEEN, LEFT ONTO R57 TO GRAAFF REINET, THEN ALONG THE R61 TO OUEENSTOWN, RIGHT INTO ROBERTSON ROAD, RIGHT INTO CALDERWOOD STREET TO TAXI RANK IN CALDERWOOD STREET QUEENSTOWN, INTO R61 TO TAXI RANK IN UMTATA AND RETURN ALONG THE SAME ROUTE. 060 KHAYELITSHA - MDANTSANE -------FROM KHAYELITSHA LEFT INTO MEW WAY, LEFT ONTO R300, RIGHT ONTO N1 ALONG Ν1 TO BEAUFORT WEST RIGHT ONTO R61 TO ABERDEEN, RIGHT ONTO R63 TO KEISKAMMAHOEK, PROCEED ALONG R352 TO TANDALA, LEFT ONTO N2 TO KING WILLIAMS TOWN, RIGHT INTO WELLINGTON STREET TO TAXI RANK IN KING WILLIAMS TOWN, MDANTSANE AND RETURN THE SAME ROUTE. 061 KHAYELITSHA - MDANTSANE _____ FROM KHAYELITSHA LEFT INTO MEW WAY, RIGHT ONTO N2, PAST SOMERSET WEST, GRABOUW, CALEDON, SWELLENDAM, RIVERSDALE, GEORGE, KNYSNA, HUMANSDORP, PORT ELIZABETH, GRAHAMSTOWN TO FISH RIVER NEAR PEDDIE AND RAY TO KING WILLIAMS TOWN MDANTSANE AND RETURN THE SAME ROUTE. E97 KHAYELITSHA - MDANTSANE _____ FROM TAXI RANK AT THE TREK GARAGE IN KHAYELITSHA, INTO LANSDOWNE ROAD, LEFT INTO MEW WAY, RIGHT ONTO N2, ALONG N2 TO PORT ELIZABETH, INTO R72, ALONG R72 TO TAXI RANK IN MDANTSANE AND RETURN ALONG THE SAME ROUTE SUBJECT TO THE CONDITION THAT ON THE FORWARD JOURNEY NO PASSENGERS ARE PICKED -UP AFTER LEAVING KHAYELITSHA AND ON THE RETURN JOURNEY NO PASSENGERS ARE DROPPED-OFF BEFORE REACHING KHAYELITSHA. M51 KHAYELITSHA - MATATIELE _____

FROM TAXI RANK AT THE TREK GARAGE IN LANSDOWNE ROAD KHAYELITSHA, LEFT TNTO MEW-WAY, LEFT ONTO R300, ONTO N1 ALONG N1 TO BEAUFORT WEST, INTO DONKIN STREET, RIGHT INTO VOORTREKKER STREET, INTO R61 TO ABERDEEN, LEFT ONTO R57 TO GRAAF REINET, LEFT ONTO N10 TO MIDDELBURG, LEFT ONTO R58 TO STEYNSBURG, MOLTENO, DORDRECHT, ELLIOT, INDWE, MACLAER, MOUNT FLETCHER STRAIGHT TO MATATIELE AND RETURN THE SAME ROUTE. E20 KHAYELITSHA - TSOLO FROM TAXI RANK AT THE TREK GARAGE KHAYELITSHA, INTO LANSDOWNE ROAD, LEFT INTO MEW WAY, LEFT ONTO N2, ALONG N2, LEFT ONTO R300 TOWARDS N1, ONTO N1, ALONG N1 TO RICHMOND, RIGHT ONTO R398, ALONG R398 TO MIDDELBURG, ONTO R56, ALONG R56 TO INDWE, RIGHT ONTO R396, ALONG R396 TO TAXI RANK AT TSOLO AND RETURN ALONG THE SAME ROUTE. F61 KHAYELITSHA - TELLE BRIDGE _____ FROM TAXI RANK AT TREK GARAGE IN LANSDOWNE ROAD KHAYELITSHA, LEFT INTO MEW WAY, LEFT ONTO N2, ALONG N2 TO R300, ONTO R300 TO N1, ONTO N1 TO COLESBERG, RIGHT ONTO R58 TO LADY GREY, RIGHT ONTO R393 TO STERKSPRUIT ONTO PALMIET AT TELLE BRIDGE AND RETURN ALONG THE SAME ROUTE. KHAYELITSHA - EAST LONDON ------FROM KHAYELITSHA, LEFT ONTO R300, ONTO N1, ALONG N1, TO BEAUFORT WEST, RIGHT INTO R61 TOWARDS GRAAF REINET, PEASTON, THROUGH JANSENVILLE, SOMERSET, BISHO, MDANTSANE, EAST LONDON AND RETURN THE SAME ROUTE. KHAYELITSHA - JOHNANNESBURG FROM KHAYELITSHA INTO MEW WAY, RIGHT INTO N2 LEFT TO R300 ONTO N1 ALONG Ν1 TO LAINGSBURG, BEAUFORT WEST STRAIGHT INTO N1, THREE SISTER, TURN LEFT N12 VICTORIA WEST BRITSTOWN, HOPE TOWN, BLOEMHOF, KIMBERLEY, WARRENTON, HOPSTAD, VENTERSDORP, POTCHEFSTROOM, JOHANNESBURG AND RETURN. OP.8248164. (2) MRWATA SINTU JOSEPH SJ ID NO 5206235682083. (3) DISTRICT: WYNBERG. POSTAL ADDRESS: NY64 NO.169, SECTION 2, GUGULETU, 7750 C/O CODETA - KHAYELITSHA CODETA KUWAIT RANK; SOLOMON, TSHUKU AVE; TRUST FUND OFFICE, SITE C; KHAYELITSHA, 7784. (4) ADDITIONAL AUTHORITY, PERMIT NO. 1572142/3 FROM MRWATA SINTU JOSEPH SJ (15 X PASSENGERS, DISTRICT: WYNBERG). (5) 1 X 15 PASSENGERS. (6) THE CONVEYANCE OF TAXI PASSENGERS. (7) AUTHORITY: Permit No. 1572142/3 EXISTING AUTHORITY C94 KHAYELITSHA - MITCHELL'S PLAIN ------FROM TAXI RANK IN KHAYELITSHA, LEFT INTO SPINE ROAD, RIGHT INTO SWARTKLIP ROAD, INTO LUZUKO AND DRIFTSAND, INTO SWARTKLIP ROAD, RIGHT INTO IMPERIAL ROAD TO TOWN CENTRE, MITCHELL'S PLAIN AND RETURN ALONG THE SAME ROUTE. E47 KUWAIT KHAYELITSHA - MITCHELL'S PLAIN _____ FROM THE TAXI RANK IN KUWAIT KHAYELITSHA, RIGHT INTO SOLOMON TSHUKU DRIVE, RIGHT INTO LANSDOWNE ROAD, RIGHT INTO MEW WAY,

RIGHT INTO SPINE ROAD, RIGHT INTO A Z BERMAN ROAD, LEFT INTO IMPERIAL ROAD, LEFT INTO 1ST AVENUE, LEFT INTO TAXI RANK AT MITCHELL'S PLAIN AND RETURN ALONG THE SAME ROUTE. E79 KUWAIT - HARARE _____ FROM TAXI RANK IN SITE C, KUWAIT, LEFT INTO SOLOMON TSHUKU STREET, LEFT INTO MAPHONGWANA AVENUE, RIGHT INTO LANSDOWNE ROAD, INTO LUZUKO AND DRIFTSAND, INTO OLD FUARE ROAD, BACK INTO LANSDOWNE ROAD, RIGHT INTO MEW WAY, LEFT INTO PAMA ROAD, RIGHT INTO KUSANA ROAD, RIGHT INTO MAKABENI ROAD, LEFT INTO SPINE ROAD, LEFT INTO NTLAZANE ROAD, RIGHT INTO STEVE BIKO ROAD, LEFT INTO BUKWAYO ROAD, RIGHT INTO NCUMO ROAD, RIGHT INTO FUNZA STREET, INTO KUYASA INTO WALTER SISULU ROAD, INTO MAKAYA OSCAR MPETHA, INTO TAMBO ROAD, INTO BATANDWA NDONDO ROAD TO HARARE AND RETURN ALONG THE SAME ROUTE. E80 KUWAIT - MAKAZA _____ FROM TAXI RANK IN SITE C, KUWAIT LEFT INTO SOLOMON TSHUKU STREET, LEFT TNTO MAPHONGWANA AVENUE, RIGHT INTO LANSDOWNE ROAD, INTO LUZUKO AND DRIFTSAND, INTO OLD FAURE ROAD, BACK INTO LANSDOWNE ROAD, RIGHT INTO MEW WAY, LEFT INTO PAMA ROAD, RIGHT INTO KUSANA ROAD, RIGHT INTO MAKABENI ROAD, LEFT INTO SPINE ROAD, INTO LWANDLE DRIVE, INTO ALBERTINA SISULU, INTO MONGEZI ROAD, INTO LAWULO, RIGHT INTO LANSDOWNE ROAD, INTO TUTU AVENUE, RIGHT INTO LINDELA ROAD TO MAKAZA AND RETURN ALONG THE SAME ROUTE. E81 KUWAIT - MACASSAR _____ FROM TAXI RANK IN SITE C KUWAIT, RIGHT INTO SOLOMON TSHUKU STREET, LEFT INTO LANSDOWNE ROAD, RIGHT INTO MEW WAY, LEFT INTO PAMA ROAD, LEFT INTO BONGA DRIVE (M45), INTO SULANI DRIVE, INTO NYATHI AVENUE, INTO LANSDOWNE ROAD, RIGHT INTO FUKUTHA ROAD, INTO CEKECHA ROAD TO MACASSAR AND RETURN ALONG THE SAME ROUTE. ADDITIONAL AUTHORITY _____ L80 KHAYELITSHA - WILLOWVALE ------FROM TAXI RANK AT THE TREK GARAGE IN LANSDOWNE ROAD KHAYELITSHA, LEFT TNTO MEW WAY, LEFT ONTO R300, ONTO N1 ALONG N1 TO BEAUFORT WEST, INTO DONKIN STREET, RIGHT INTO VOORTREKKER STREET, INTO R61, ALONG R61 TO ABERDEEN, LEFT ONTO R57 TO GRAAFF REINET, THEN ALONG THE R61 TO QUEENSTOWN, COFIMVABA, TSOMO, NGQAMAKHWE, BUTTERWORTH, IDUTYWA STRAIGHT TO WILLOWVALE AND RETURN. 537 KHAYELITSHA - EAST LONDON ------FROM THE TREK GARAGE IN LANSDOWNE ROAD KHAYELITSHA, LEFT INTO MEW WAY, LEFT ONTO N2, LEFT ONTO R300, ONTO N1, ALONG N1 UNTIL BEAUFORT WEST, RIGHT INTO R61, ALONG R61 TOWARDS GRAAFF REINETTE, TURN RIGHT TO PORT ELIZABETH, THROUGH JANSENVILLE, SOMERSET EAST, ADELAIDE, FORT BEAUFORT, MADALA, ALICE. KING WILLIAMS TOWN TO EAST LONDON AND RETURN ALONG THE SAME ROUTE. C38 KHAYELITSHA - QUEENSTOWN ------

FROM THE TAXI RANK AT THE TREK GARAGE IN LANSDOWNE ROAD KHAYELITSHA, LEFT INTO MEW WAY, LEFT ONTO R300, ONTO N1, ALONG N1 TO BEAUFORT WEST, INTO DONKIN STREET, RIGHT INTO VOORTREKKER STREET, INTO R61, ALONG R61 TO ABERDEEN, LEFT ONTO R57 TO GRAAFF REINET, THEN ALONG THE R61 TO QUEENSTOWN, RIGHT INTO ROBERTSON ROAD, RIGHT INTO CALDERWOOD STREET TO TAXI RANK IN CALDERWOOD STREET QUEENSTOWN AND RETURN ALONG THE SAME ROUTE. F55 KHAYELITSHA - KING WILLIAMSTOWN _____ FROM TAXI RANK AT THE TREK GARAGE IN KHAYELITSHA, INTO LANSDOWNE ROAD, LEFT INTO MEW WAY, RIGHT ONTO N2, ALONG N2 TO KING WILLIAMSTOWN AND RETURN ALONG THE SAME ROUTE. L79 KHAYELITSHA - LADY FRERE _____ FROM TAXI RANK AT THE TREK GARAGE IN LANSDOWNE ROAD KHAYELITSHA, LEFT TNTO MEW WAY, LEFT ONTO R300, ONTO N1 ALONG N1 TO BEAUFORT WEST INTO DONKIN STREET, RIGHT INTO VOORTREKKER STREET, INTO R61, ALONG R61 TO ABERDEEN, LEFT ONTO R57 TO GRAAF REINET, THEN ALONG THE R61 TO QUEENSTOWN, STRAIGHT TO LADY FRERE AND RETURN THE SAME ROUTE. E9 KHAYELITSHA - EAST LONDON _____ FROM TAXI RANK AT THE TREK GARAGE IN KHAYELITSHA, INTO LANSDOWNE ROAD, LEFT INTO MEW WAY, RIGHT ONTO N2, ALONG N2 TO KING WILLIAMSTOWN, ALONG N2 TO THE AMALINDA OFF-RAMP IN EAST LONDON, PROCEED ALONG THE OFF-RAMP TO THE STOP STREET, TURN RIGHT INTO VOORTREKKER ROAD AND PROCEED ALONG VOORTREKKER ROAD WHICH BECOMES AMALINDA MAIN ROAD TO THE FRERE HOSPITAL, TURN RIGHT INTO LENNOX ROAD AND PROCEED TO THE 4 WAY STOP AT THE ORIENTAL PLAZA, PROCEED ALONG MILNER ROAD TO THE STOP STREET, TURN RIGHT INTO ST. JOHN'S ROAD TO THE ROBOT, THEN TURN LEFT INTO NORTH WEST EXPRESS WAY, PROCEED ALONG NORTH WEST EXPRESS WAY WHICH BECOMES BUFFALO STREET, TURN INTO EAST LONDON TAXI CITY RANK AND RETURN. E98 KHAYELITSHA - UMTATA _____ FROM THE TAXI RANK AT THE TREK GARAGE IN LANSDOWNE ROAD KHAYELITSHA, LEFT INTO MEW WAY, LEFT ONTO R300, ONTO N1, ALONG N1 TO BEAUFORT WEST, INTO DONKIN STREET, RIGHT INTO VOORTREKKER STREET, INTO R61, ALONG R61 TO ABERDEEN, LEFT ONTO R57 TO GRAAFF REINET, THEN ALONG THE R61 TO QUEENSTOWN, RIGHT INTO ROBERTSON ROAD, RIGHT INTO CALDERWOOD STREET TO TAXI RANK IN CALDERWOOD STREET QUEENSTOWN, INTO R61 TO TAXI RANK IN UMTATA AND RETURN ALONG THE SAME ROUTE. 060 KHAYELITSHA - MDANTSANE FROM KHAYELITSHA LEFT INTO MEW WAY, LEFT ONTO R300, RIGHT ONTO N1 ALONG Ν1 TO BEAUFORT WEST RIGHT ONTO R61 TO ABERDEEN, RIGHT ONTO R63 TO KEISKAMMAHOEK, PROCEED ALONG R352 TO TANDALA, LEFT ONTO N2 TO KING WILLIAMS TOWN, RIGHT INTO WELLINGTON STREET TO TAXI RANK IN KING WILLIAMS TOWN, MDANTSANE AND RETURN THE SAME ROUTE. 061 KHAYELITSHA - MDANTSANE

------FROM KHAYELITSHA LEFT INTO MEW WAY, RIGHT ONTO N2, PAST SOMERSET WEST, GRABOUW, CALEDON, SWELLENDAM, RIVERSDALE, GEORGE, KNYSNA, HUMANSDORP, PORT ELIZABETH, GRAHAMSTOWN TO FISH RIVER NEAR PEDDIE AND RAY TO KING WILLIAMS TOWN MDANTSANE AND RETURN THE SAME ROUTE. E97 KHAYELITSHA - MDANTSANE _____ FROM TAXI RANK AT THE TREK GARAGE IN KHAYELITSHA, INTO LANSDOWNE ROAD, LEFT INTO MEW WAY, RIGHT ONTO N2, ALONG N2 TO PORT ELIZABETH, INTO R72, ALONG R72 TO TAXI RANK IN MDANTSANE AND RETURN ALONG THE SAME ROUTE SUBJECT TO THE CONDITION THAT ON THE FORWARD JOURNEY NO PASSENGERS ARE PICKED -UP AFTER LEAVING KHAYELITSHA AND ON THE RETURN JOURNEY NO PASSENGERS ARE DROPPED-OFF BEFORE REACHING KHAYELITSHA. M51 KHAYELITSHA - MATATIELE FROM TAXI RANK AT THE TREK GARAGE IN LANSDOWNE ROAD KHAYELITSHA, LEFT TNTO MEW-WAY, LEFT ONTO R300, ONTO N1 ALONG N1 TO BEAUFORT WEST, INTO DONKIN STREET, RIGHT INTO VOORTREKKER STREET, INTO R61 TO ABERDEEN, LEFT ONTO R57 TO GRAAF REINET, LEFT ONTO N10 TO MIDDELBURG, LEFT ONTO R58 TO STEYNSBURG, MOLTENO, DORDRECHT, ELLIOT, INDWE, MACLAER, MOUNT FLETCHER STRAIGHT TO MATATIELE AND RETURN THE SAME ROUTE. E20 KHAYELITSHA - TSOLO _____ FROM TAXI RANK AT THE TREK GARAGE KHAYELITSHA, INTO LANSDOWNE ROAD, LEFT INTO MEW WAY, LEFT ONTO N2, ALONG N2, LEFT ONTO R300 TOWARDS N1, ONTO N1, ALONG N1 TO RICHMOND, RIGHT ONTO R398, ALONG R398 TO MIDDELBURG, ONTO R56, ALONG R56 TO INDWE, RIGHT ONTO R396, ALONG R396 TO TAXI RANK AT TSOLO AND RETURN ALONG THE SAME ROUTE. F61 KHAYELITSHA - TELLE BRIDGE _____ FROM TAXI RANK AT TREK GARAGE IN LANSDOWNE ROAD KHAYELITSHA, LEFT INTO MEW WAY, LEFT ONTO N2, ALONG N2 TO R300, ONTO R300 TO N1, ONTO N1 TO COLESBERG, RIGHT ONTO R58 TO LADY GREY, RIGHT ONTO R393 TO STERKSPRUIT ONTO PALMIET AТ TELLE BRIDGE AND RETURN ALONG THE SAME ROUTE. KHAYELITSHA - EAST LONDON _____ FROM KHAYELITSHA, LEFT ONTO R300, ONTO N1, ALONG N1, TO BEAUFORT WEST, RIGHT INTO R61 TOWARDS GRAAF REINET, PEASTON, THROUGH JANSENVILLE, SOMERSET, BISHO, MDANTSANE, EAST LONDON AND RETURN THE SAME ROUTE. KHAYELITSHA - JOHNANNESBURG _____ FROM KHAYELITSHA INTO MEW WAY, RIGHT INTO N2 LEFT TO R300 ONTO N1 ALONG Ν1 TO LAINGSBURG, BEAUFORT WEST STRAIGHT INTO N1, THREE SISTER, TURN LEFT N12 VICTORIA WEST BRITSTOWN, HOPE TOWN, BLOEMHOF, KIMBERLEY, WARRENTON, HOPSTAD, VENTERSDORP, POTCHEFSTROOM, JOHANNESBURG AND RETURN.

OP.8248166. (2) TYAFA DAMBILE MARTHINUS DM ID NO 5304125825084. (3) DISTRICT: WYNBERG. POSTAL ADDRESS: 987 QWILI STREET, VILLAGE 2, PHILIPPI, 7785 C/O CODETA - KHAYELITSHA CODETA KUWAIT RANK; SOLOMON, TSHUKU AVE; TRUST FUND OFFICE, SITE C; KHAYELITSHA, 7784. (4) ADDITIONAL AUTHORITY, PERMIT NO. 1528766/7 FROM TYAFA DAMBILE MARTHINUS DM (15 X PASSENGERS, DISTRICT: WYNBERG). (5) 1 X 15 PASSENGERS. (6) THE CONVEYANCE OF TAXI PASSENGERS. (7) AUTHORITY: Permit No. 1528766/7 EXISTING AUTHORITY C94 KHAYELITSHA - MITCHELL'S PLAIN _____. FROM TAXI RANK IN KHAYELITSHA, LEFT INTO SPINE ROAD, RIGHT INTO SWARTKLIP ROAD, INTO LUZUKO AND DRIFTSAND, INTO SWARTKLIP ROAD, RIGHT INTO IMPERIAL ROAD TO TOWN CENTRE, MITCHELL'S PLAIN AND RETURN ALONG THE SAME ROUTE. E47 KUWAIT KHAYELITSHA - MITCHELL'S PLAIN _____ FROM THE TAXI RANK IN KUWAIT KHAYELITSHA, RIGHT INTO SOLOMON TSHUKU DRIVE, RIGHT INTO LANSDOWNE ROAD, RIGHT INTO MEW WAY, RIGHT INTO SPINE ROAD, RIGHT INTO A Z BERMAN ROAD, LEFT INTO IMPERIAL ROAD, LEFT INTO 1ST AVENUE, LEFT INTO TAXI RANK AT MITCHELL'S PLAIN AND RETURN ALONG THE SAME ROUTE. E48 KUWAIT KHAYELITSHA - MITCHELL'S PLAIN ------FROM THE TAXI RANK IN KUWAIT KHAYELITSHA, RIGHT INTO SOLOMON TSHUKU DRIVE, LEFT INTO LANSDOWNE ROAD, LEFT INTO SWARTKLIP ROAD, RIGHT INTO HIGHLANDS ROAD, LEFT INTO A Z BERMAN ROAD, RIGHT INTO IMPERIAL ROAD, LEFT INTO 1ST AVENUE, LEFT INTO TAXI RANK AT MITCHELL'S PLAIN AND RETURN ALONG THE SAME ROUTE. E79 KUWAIT - HARARE _____ FROM TAXI RANK IN SITE C, KUWAIT, LEFT INTO SOLOMON TSHUKU STREET, LEFT INTO MAPHONGWANA AVENUE, RIGHT INTO LANSDOWNE ROAD, INTO LUZUKO AND DRIFTSAND, INTO OLD FUARE ROAD, BACK INTO LANSDOWNE ROAD, RIGHT INTO MEW WAY, LEFT INTO PAMA ROAD, RIGHT INTO KUSANA ROAD, RIGHT INTO MAKABENI ROAD, LEFT INTO SPINE ROAD, LEFT INTO NTLAZANE ROAD, RIGHT INTO STEVE BIKO ROAD, LEFT INTO BUKWAYO ROAD, RIGHT INTO NCUMO ROAD, RIGHT INTO FUNZA STREET, INTO KUYASA INTO WALTER SISULU ROAD, INTO MAKAYA OSCAR MPETHA, INTO TAMBO ROAD, INTO BATANDWA NDONDO ROAD TO HARARE AND RETURN ALONG THE SAME ROUTE. E80 KUWAIT - MAKAZA _____ FROM TAXI RANK IN SITE C, KUWAIT LEFT INTO SOLOMON TSHUKU STREET, LEFT INTO MAPHONGWANA AVENUE, RIGHT INTO LANSDOWNE ROAD, INTO LUZUKO AND DRIFTSAND, INTO OLD FAURE ROAD, BACK INTO LANSDOWNE ROAD, RIGHT INTO MEW WAY, LEFT INTO PAMA ROAD, RIGHT INTO KUSANA ROAD, RIGHT INTO MAKABENI ROAD, LEFT TNTO SPINE ROAD, INTO LWANDLE DRIVE, INTO ALBERTINA SISULU, INTO MONGEZI ROAD, INTO LAWULO, RIGHT INTO LANSDOWNE ROAD, INTO TUTU AVENUE, RIGHT INTO LINDELA ROAD TO MAKAZA AND RETURN ALONG THE SAME ROUTE. E81 KUWAIT - MACASSAR _____ FROM TAXI RANK IN SITE C KUWAIT, RIGHT INTO SOLOMON TSHUKU STREET, LEFT INTO LANSDOWNE ROAD, RIGHT INTO MEW WAY, LEFT INTO PAMA ROAD, LEFT INTO

BONGA DRIVE (M45), INTO SULANI DRIVE, INTO NYATHI AVENUE, INTO LANSDOWNE

ROAD, RIGHT INTO FUKUTHA ROAD, INTO CEKECHA ROAD TO MACASSAR AND RETURN ALONG THE SAME ROUTE. ADDITIONAL AUTHORITY _____ L80 KHAYELITSHA - WILLOWVALE _____ FROM TAXI RANK AT THE TREK GARAGE IN LANSDOWNE ROAD KHAYELITSHA, LEFT TNTO MEW WAY, LEFT ONTO R300, ONTO N1 ALONG N1 TO BEAUFORT WEST, INTO DONKIN STREET, RIGHT INTO VOORTREKKER STREET, INTO R61, ALONG R61 TO ABERDEEN, LEFT ONTO R57 TO GRAAFF REINET, THEN ALONG THE R61 TO QUEENSTOWN, COFIMVABA, TSOMO, NGQAMAKHWE, BUTTERWORTH, IDUTYWA STRAIGHT TO WILLOWVALE AND RETURN. 537 KHAYELITSHA - EAST LONDON FROM THE TREK GARAGE IN LANSDOWNE ROAD KHAYELITSHA, LEFT INTO MEW WAY, LEFT ONTO N2, LEFT ONTO R300, ONTO N1, ALONG N1 UNTIL BEAUFORT WEST, RIGHT TNTO R61, ALONG R61 TOWARDS GRAAFF REINETTE, TURN RIGHT TO PORT ELIZABETH, THROUGH JANSENVILLE, SOMERSET EAST, ADELAIDE, FORT BEAUFORT, MADALA, ALICE, KING WILLIAMS TOWN TO EAST LONDON AND RETURN ALONG THE SAME ROUTE. C38 KHAYELITSHA - QUEENSTOWN FROM THE TAXI RANK AT THE TREK GARAGE IN LANSDOWNE ROAD KHAYELITSHA, LEFT INTO MEW WAY, LEFT ONTO R300, ONTO N1, ALONG N1 TO BEAUFORT WEST, INTO DONKIN STREET, RIGHT INTO VOORTREKKER STREET, INTO R61, ALONG R61 TO ABERDEEN, LEFT ONTO R57 TO GRAAFF REINET, THEN ALONG THE R61 TO QUEENSTOWN, RIGHT INTO ROBERTSON ROAD, RIGHT INTO CALDERWOOD STREET TO TAXI RANK IN CALDERWOOD STREET QUEENSTOWN AND RETURN ALONG THE SAME ROUTE. F55 KHAYELITSHA - KING WILLIAMSTOWN _____ FROM TAXI RANK AT THE TREK GARAGE IN KHAYELITSHA, INTO LANSDOWNE ROAD, LEFT INTO MEW WAY, RIGHT ONTO N2, ALONG N2 TO KING WILLIAMSTOWN AND RETURN ALONG THE SAME ROUTE. L79 KHAYELITSHA - LADY FRERE FROM TAXI RANK AT THE TREK GARAGE IN LANSDOWNE ROAD KHAYELITSHA, LEFT TNTO MEW WAY, LEFT ONTO R300, ONTO N1 ALONG N1 TO BEAUFORT WEST INTO DONKIN STREET, RIGHT INTO VOORTREKKER STREET, INTO R61, ALONG R61 TO ABERDEEN, LEFT ONTO R57 TO GRAAF REINET, THEN ALONG THE R61 TO QUEENSTOWN, STRAIGHT TO LADY FRERE AND RETURN THE SAME ROUTE. E9 KHAYELITSHA - EAST LONDON _____ FROM TAXI RANK AT THE TREK GARAGE IN KHAYELITSHA, INTO LANSDOWNE ROAD, LEFT INTO MEW WAY, RIGHT ONTO N2, ALONG N2 TO KING WILLIAMSTOWN, ALONG N2 TO THE AMALINDA OFF-RAMP IN EAST LONDON, PROCEED ALONG THE OFF-RAMP TO THE STOP STREET, TURN RIGHT INTO VOORTREKKER ROAD AND PROCEED ALONG VOORTREKKER ROAD WHICH BECOMES AMALINDA MAIN ROAD TO THE FRERE HOSPITAL, TURN RIGHT INTO

LENNOX ROAD AND PROCEED TO THE 4 WAY STOP AT THE ORIENTAL PLAZA, PROCEED ALONG MILNER ROAD TO THE STOP STREET, TURN RIGHT INTO ST. JOHN'S ROAD TO THE ROBOT, THEN TURN LEFT INTO NORTH WEST EXPRESS WAY, PROCEED ALONG NORTH WEST EXPRESS WAY WHICH BECOMES BUFFALO STREET, TURN INTO EAST LONDON TAXI CITY RANK AND RETURN. E98 KHAYELITSHA - UMTATA _____ FROM THE TAXI RANK AT THE TREK GARAGE IN LANSDOWNE ROAD KHAYELITSHA, LEFT INTO MEW WAY, LEFT ONTO R300, ONTO N1, ALONG N1 TO BEAUFORT WEST, INTO DONKIN STREET, RIGHT INTO VOORTREKKER STREET, INTO R61, ALONG R61 TO ABERDEEN, LEFT ONTO R57 TO GRAAFF REINET, THEN ALONG THE R61 TO QUEENSTOWN, RIGHT INTO ROBERTSON ROAD, RIGHT INTO CALDERWOOD STREET TO TAXI RANK IN CALDERWOOD STREET QUEENSTOWN, INTO R61 TO TAXI RANK IN UMTATA AND RETURN ALONG THE SAME ROUTE. 060 KHAYELITSHA - MDANTSANE _____ FROM KHAYELITSHA LEFT INTO MEW WAY, LEFT ONTO R300, RIGHT ONTO N1 ALONG Ν1 TO BEAUFORT WEST RIGHT ONTO R61 TO ABERDEEN, RIGHT ONTO R63 TO KEISKAMMAHOEK, PROCEED ALONG R352 TO TANDALA, LEFT ONTO N2 TO KING WILLIAMS TOWN, RIGHT INTO WELLINGTON STREET TO TAXI RANK IN KING WILLIAMS TOWN, MDANTSANE AND RETURN THE SAME ROUTE. 061 KHAYELITSHA - MDANTSANE _____ FROM KHAYELITSHA LEFT INTO MEW WAY, RIGHT ONTO N2, PAST SOMERSET WEST, GRABOUW, CALEDON, SWELLENDAM, RIVERSDALE, GEORGE, KNYSNA, HUMANSDORP, PORT ELIZABETH, GRAHAMSTOWN TO FISH RIVER NEAR PEDDIE AND RAY TO KING WILLIAMS TOWN MDANTSANE AND RETURN THE SAME ROUTE. E97 KHAYELITSHA - MDANTSANE _____ FROM TAXI RANK AT THE TREK GARAGE IN KHAYELITSHA, INTO LANSDOWNE ROAD, LEFT INTO MEW WAY, RIGHT ONTO N2, ALONG N2 TO PORT ELIZABETH, INTO R72, ALONG R72 TO TAXI RANK IN MDANTSANE AND RETURN ALONG THE SAME ROUTE SUBJECT TO THE CONDITION THAT ON THE FORWARD JOURNEY NO PASSENGERS ARE PICKED -UP AFTER LEAVING KHAYELITSHA AND ON THE RETURN JOURNEY NO PASSENGERS ARE DROPPED-OFF BEFORE REACHING KHAYELITSHA. M51 KHAYELITSHA - MATATIELE _____. FROM TAXI RANK AT THE TREK GARAGE IN LANSDOWNE ROAD KHAYELITSHA, LEFT TNTO MEW-WAY, LEFT ONTO R300, ONTO N1 ALONG N1 TO BEAUFORT WEST, INTO DONKIN STREET, RIGHT INTO VOORTREKKER STREET, INTO R61 TO ABERDEEN, LEFT ONTO R57 TO GRAAF REINET, LEFT ONTO N10 TO MIDDELBURG, LEFT ONTO R58 TO STEYNSBURG, MOLTENO, DORDRECHT, ELLIOT, INDWE, MACLAER, MOUNT FLETCHER STRAIGHT TO MATATIELE AND RETURN THE SAME ROUTE. E20 KHAYELITSHA - TSOLO _____ FROM TAXI RANK AT THE TREK GARAGE KHAYELITSHA, INTO LANSDOWNE ROAD, LEFT

INTO MEW WAY, LEFT ONTO N2, ALONG N2, LEFT ONTO R300 TOWARDS N1, ONTO N1, ALONG N1 TO RICHMOND, RIGHT ONTO R398, ALONG R398 TO MIDDELBURG, ONTO R56,

ALONG R56 TO INDWE, RIGHT ONTO R396, ALONG R396 TO TAXI RANK AT TSOLO AND RETURN ALONG THE SAME ROUTE. F61 KHAYELITSHA - TELLE BRIDGE ------FROM TAXI RANK AT TREK GARAGE IN LANSDOWNE ROAD KHAYELITSHA, LEFT INTO MEW WAY, LEFT ONTO N2, ALONG N2 TO R300, ONTO R300 TO N1, ONTO N1 TO COLESBERG, RIGHT ONTO R58 TO LADY GREY, RIGHT ONTO R393 TO STERKSPRUIT ONTO PALMIET AТ TELLE BRIDGE AND RETURN ALONG THE SAME ROUTE. KHAYELITSHA - EAST LONDON _____ FROM KHAYELITSHA, LEFT ONTO R300, ONTO N1, ALONG N1, TO BEAUFORT WEST, RIGHT INTO R61 TOWARDS GRAAF REINET, PEASTON, THROUGH JANSENVILLE, SOMERSET, BISHO, MDANTSANE, EAST LONDON AND RETURN THE SAME ROUTE. KHAYELITSHA - JOHNANNESBURG _____ FROM KHAYELITSHA INTO MEW WAY, RIGHT INTO N2 LEFT TO R300 ONTO N1 ALONG Ν1 TO LAINGSBURG, BEAUFORT WEST STRAIGHT INTO N1, THREE SISTER, TURN LEFT N12 VICTORIA WEST BRITSTOWN, HOPE TOWN, BLOEMHOF, KIMBERLEY, WARRENTON, HOPSTAD, VENTERSDORP, POTCHEFSTROOM, JOHANNESBURG AND RETURN. OP.8248167. (2) ADONIS SAMUEL ZAMILE SZ ID NO 3702025245083. (3) DISTRICT: WYNBERG. POSTAL ADDRESS: 34331 FUMANI STREET, HARARE, KHAYELITSHA, 7784 C/O CODETA - KHAYELITSHA CODETA KUWAIT RANK; SOLOMON, TSHUKU AVE; TRUST FUND OFFICE, SITE C; KHAYELITSHA, 7784. (4) ADDITIONAL AUTHORITY, PERMIT NO. 1787370/0 FROM ADONIS SAMUEL ZAMILE SZ (13 X PASSENGERS, DISTRICT: WYNBERG). (5) 1 X 13 PASSENGERS. (6) THE CONVEYANCE OF TAXI PASSENGERS. (7) AUTHORITY: Permit No. 1787370/0 EXISTING AUTHORITY C94 KHAYELITSHA - MITCHELLS PLAIN FROM TAXI RANK IN KHAYELITSHA, LEFT INTO SPINE ROAD, RIGHT INTO SWARTKLIP ROAD, INTO LUZUKO AND DRIFTSAND, INTO SWARTKLIP ROAD, RIGHT INTO IMPERIAL ROAD TO TOWN CENTRE MITCHELLS PLAIN AND RETURN ALONG THE SAME ROUTE. E47 KUWAIT KHAYELITSHA - MITCHELL'S PLAIN _____ FROM THE TAXI RANK IN KUWAIT KHAYELITSHA, RIGHT INTO SOLOMON TSHUKU DRIVE. RIGHT INTO LASNSDOWNE ROAD, RIGHT INTO MEW WAY, RIGHT INTO SPINE ROAD, RIGHT INTO A Z BERMAN ROAD, LEFT INTO IMPERIAL ROAD, LEFT INTO 1ST AVE, LEFT INTO TAXI RANK AT MITCHELLS PLAIN AND RETURN ALONG THE SAME ROUTE. ADDITIONAL AUTHORITY L80 KHAYELITSHA - WILLOWVALE _____ FROM TAXI RANK AT THE TREK GARAGE IN LANSDOWNE ROAD KHAYELITSHA, LEFT TNTO MEW WAY, LEFT ONTO R300, ONTO N1 ALONG N1 TO BEAUFORT WEST, INTO DONKIN STREET, RIGHT INTO VOORTREKKER STREET, INTO R61, ALONG R61 TO ABERDEEN, LEFT ONTO R57 TO GRAAFF REINET, THEN ALONG THE R61 TO QUEENSTOWN, COFIMVABA, TSOMO, NGQAMAKHWE, BUTTERWORTH, IDUTYWA STRAIGHT TO WILLOWVALE AND RETURN.

537 KHAYELITSHA - EAST LONDON _____ FROM THE TREK GARAGE IN LANSDOWNE ROAD KHAYELITSHA, LEFT INTO MEW WAY, LEFT ONTO N2, LEFT ONTO R300, ONTO N1, ALONG N1 UNTIL BEAUFORT WEST, RIGHT INTO R61, ALONG R61 TOWARDS GRAAFF REINETTE, TURN RIGHT TO PORT ELIZABETH, THROUGH JANSENVILLE, SOMERSET EAST, ADELAIDE, FORT BEAUFORT, MADALA, ALICE, KING WILLIAMS TOWN TO EAST LONDON AND RETURN ALONG THE SAME ROUTE. C38 KHAYELITSHA - QUEENSTOWN _____ FROM THE TAXI RANK AT THE TREK GARAGE IN LANSDOWNE ROAD KHAYELITSHA, LEFT INTO MEW WAY, LEFT ONTO R300, ONTO N1, ALONG N1 TO BEAUFORT WEST, INTO DONKIN STREET, RIGHT INTO VOORTREKKER STREET, INTO R61, ALONG R61 TO ABERDEEN, LEFT ONTO R57 TO GRAAFF REINET, THEN ALONG THE R61 TO QUEENSTOWN, RIGHT INTO ROBERTSON ROAD, RIGHT INTO CALDERWOOD STREET TO TAXI RANK IN CALDERWOOD STREET OUEENSTOWN AND RETURN ALONG THE SAME ROUTE. F55 KHAYELITSHA - KING WILLIAMSTOWN _____ FROM TAXI RANK AT THE TREK GARAGE IN KHAYELITSHA, INTO LANSDOWNE ROAD, LEFT INTO MEW WAY, RIGHT ONTO N2, ALONG N2 TO KING WILLIAMSTOWN AND RETURN ALONG THE SAME ROUTE. L79 KHAYELITSHA - LADY FRERE _____ FROM TAXI RANK AT THE TREK GARAGE IN LANSDOWNE ROAD KHAYELITSHA, LEFT INTO MEW WAY, LEFT ONTO R300, ONTO N1 ALONG N1 TO BEAUFORT WEST INTO DONKIN STREET, RIGHT INTO VOORTREKKER STREET, INTO R61, ALONG R61 TO ABERDEEN, LEFT ONTO R57 TO GRAAF REINET, THEN ALONG THE R61 TO QUEENSTOWN, STRAIGHT TO LADY FRERE AND RETURN THE SAME ROUTE. E9 KHAYELITSHA - EAST LONDON FROM TAXI RANK AT THE TREK GARAGE IN KHAYELITSHA, INTO LANSDOWNE ROAD, LEFT INTO MEW WAY, RIGHT ONTO N2, ALONG N2 TO KING WILLIAMSTOWN, ALONG N2 TO THE AMALINDA OFF-RAMP IN EAST LONDON, PROCEED ALONG THE OFF-RAMP TO THE STOP STREET, TURN RIGHT INTO VOORTREKKER ROAD AND PROCEED ALONG VOORTREKKER ROAD WHICH BECOMES AMALINDA MAIN ROAD TO THE FRERE HOSPITAL, TURN RIGHT INTO LENNOX ROAD AND PROCEED TO THE 4 WAY STOP AT THE ORIENTAL PLAZA, PROCEED ALONG MILNER ROAD TO THE STOP STREET, TURN RIGHT INTO ST. JOHN'S ROAD TO THE ROBOT, THEN TURN LEFT INTO NORTH WEST EXPRESS WAY, PROCEED ALONG NORTH WEST EXPRESS WAY WHICH BECOMES BUFFALO STREET, TURN INTO EAST LONDON TAXI CITY RANK AND RETURN. E98 KHAYELITSHA - UMTATA FROM THE TAXI RANK AT THE TREK GARAGE IN LANSDOWNE ROAD KHAYELITSHA, LEFT INTO MEW WAY, LEFT ONTO R300, ONTO N1, ALONG N1 TO BEAUFORT WEST, INTO DONKIN STREET, RIGHT INTO VOORTREKKER STREET, INTO R61, ALONG R61 TO ABERDEEN, LEFT ONTO R57 TO GRAAFF REINET, THEN ALONG THE R61 TO QUEENSTOWN,

RIGHT INTO ROBERTSON ROAD, RIGHT INTO CALDERWOOD STREET TO TAXI RANK IN

540 No. 35484

CALDERWOOD STREET QUEENSTOWN, INTO R61 TO TAXI RANK IN UMTATA AND RETURN ALONG THE SAME ROUTE. 060 KHAYELITSHA - MDANTSANE _____ FROM KHAYELITSHA LEFT INTO MEW WAY, LEFT ONTO R300, RIGHT ONTO N1 ALONG Ν1 TO BEAUFORT WEST RIGHT ONTO R61 TO ABERDEEN, RIGHT ONTO R63 TO KEISKAMMAHOEK, PROCEED ALONG R352 TO TANDALA, LEFT ONTO N2 TO KING WILLIAMS TOWN, RIGHT INTO WELLINGTON STREET TO TAXI RANK IN KING WILLIAMS TOWN, MDANTSANE AND RETURN THE SAME ROUTE. 061 KHAYELITSHA - MDANTSANE _____ FROM KHAYELITSHA LEFT INTO MEW WAY, RIGHT ONTO N2, PAST SOMERSET WEST, GRABOUW, CALEDON, SWELLENDAM, RIVERSDALE, GEORGE, KNYSNA, HUMANSDORP, PORT ELIZABETH, GRAHAMSTOWN TO FISH RIVER NEAR PEDDIE AND RAY TO KING WILLIAMS TOWN MDANTSANE AND RETURN THE SAME ROUTE. E97 KHAYELITSHA - MDANTSANE FROM TAXI RANK AT THE TREK GARAGE IN KHAYELITSHA, INTO LANSDOWNE ROAD, LEFT INTO MEW WAY, RIGHT ONTO N2, ALONG N2 TO PORT ELIZABETH, INTO R72, ALONG R72 TO TAXI RANK IN MDANTSANE AND RETURN ALONG THE SAME ROUTE SUBJECT TO THE CONDITION THAT ON THE FORWARD JOURNEY NO PASSENGERS ARE PICKED -UP AFTER LEAVING KHAYELITSHA AND ON THE RETURN JOURNEY NO PASSENGERS ARE DROPPED-OFF BEFORE REACHING KHAYELITSHA. M51 KHAYELITSHA - MATATIELE _____ FROM TAXI RANK AT THE TREK GARAGE IN LANSDOWNE ROAD KHAYELITSHA, LEFT INTO MEW-WAY, LEFT ONTO R300, ONTO N1 ALONG N1 TO BEAUFORT WEST, INTO DONKIN STREET, RIGHT INTO VOORTREKKER STREET, INTO R61 TO ABERDEEN, LEFT ONTO R57 TO GRAAF REINET, LEFT ONTO N10 TO MIDDELBURG, LEFT ONTO R58 TO STEYNSBURG. MOLTENO, DORDRECHT, ELLIOT, INDWE, MACLAER, MOUNT FLETCHER STRAIGHT TO MATATIELE AND RETURN THE SAME ROUTE. E20 KHAYELITSHA - TSOLO _____ FROM TAXI RANK AT THE TREK GARAGE KHAYELITSHA, INTO LANSDOWNE ROAD, LEFT INTO MEW WAY, LEFT ONTO N2, ALONG N2, LEFT ONTO R300 TOWARDS N1, ONTO N1, ALONG N1 TO RICHMOND, RIGHT ONTO R398, ALONG R398 TO MIDDELBURG, ONTO R56, ALONG R56 TO INDWE, RIGHT ONTO R396, ALONG R396 TO TAXI RANK AT TSOLO AND RETURN ALONG THE SAME ROUTE. F61 KHAYELITSHA - TELLE BRIDGE ------FROM TAXI RANK AT TREK GARAGE IN LANSDOWNE ROAD KHAYELITSHA, LEFT INTO MEW WAY, LEFT ONTO N2, ALONG N2 TO R300, ONTO R300 TO N1, ONTO N1 TO COLESBERG, RIGHT ONTO R58 TO LADY GREY, RIGHT ONTO R393 TO STERKSPRUIT ONTO PALMIET AТ TELLE BRIDGE AND RETURN ALONG THE SAME ROUTE. KHAYELITSHA - EAST LONDON -----FROM KHAYELITSHA, LEFT ONTO R300, ONTO N1, ALONG N1, TO BEAUFORT WEST,

No. 35484 **541**

RIGHT INTO R61 TOWARDS GRAAF REINET, PEASTON, THROUGH JANSENVILLE, SOMERSET, BISHO, MDANTSANE, EAST LONDON AND RETURN THE SAME ROUTE. KHAYELITSHA - JOHNANNESBURG _____ FROM KHAYELITSHA INTO MEW WAY, RIGHT INTO N2 LEFT TO R300 ONTO N1 ALONG Ν1 TO LAINGSBURG, BEAUFORT WEST STRAIGHT INTO N1, THREE SISTER, TURN LEFT N12 VICTORIA WEST BRITSTOWN, HOPE TOWN, BLOEMHOF, KIMBERLEY, WARRENTON, HOPSTAD, VENTERSDORP, POTCHEFSTROOM, JOHANNESBURG AND RETURN. OP.8248169. (2) ADONIS SAMUEL ZAMILE SZ ID NO 3702025245083. (3) DISTRICT: WYNBERG. POSTAL ADDRESS: 34331 FUMANI STREET, HARARE, KHAYELITSHA, 7784 C/O CODETA - KHAYELITSHA CODETA KUWAIT RANK; SOLOMON, TSHUKU AVE; TRUST FUND OFFICE, SITE C; KHAYELITSHA, 7784. (4) ADDITIONAL AUTHORITY, PERMIT NO. 1786032/0 FROM ADONIS SAMUEL ZAMILE SZ (15 X PASSENGERS, DISTRICT: WYNBERG). (5) 1 X 15 PASSENGERS. (6) THE CONVEYANCE OF TAXI PASSENGERS. (7) AUTHORITY: Permit No. 1786032/0 EXISTING AUTHORITY C94 KHAYELITSHA - MITCHELLS PLAIN _____ FROM TAXI RANK IN KHAYELITSHA, LEFT INTO SPINE ROAD, RIGHT INTO SWARTKLIP ROAD, INTO LUZUKO AND DRIFTSAND, INTO SWARTKLIP ROAD, RIGHT INTO IMPERIAL ROAD TO TOWN CENTRE MITCHELLS PLAIN AND RETURN ALONG THE SAME ROUTE. E47 KUWAIT KHAYELITSHA - MITCHELL'S PLAIN ----- FROM THE TAXI RANK IN KUWAIT KHAYELITSHA, RIGHT INTO SOLOMON TSHUKU DRIVE, RIGHT INTO LASNSDOWNE ROAD, RIGHT INTO MEW WAY, RIGHT INTO SPINE ROAD, RIGHT INTO A Z BERMAN ROAD, LEFT INTO IMPERIAL ROAD, LEFT INTO 1ST AVE, LEFT INTO TAXI RANK AT MITCHELLS PLAIN AND RETURN ALONG THE SAME ROUTE. E48 KUWAIT KHAYELITSHA - MITCHELLS PLAIN _____ FROM THE TAXI RANK IN KUWAIT KHAYELITSHA, RIGHT INTO SOLOMON TSHUKU DRIVE. LEFT INTO LASNSDOWNE ROAD, LEFT INTO SWARTKLIP ROAD, RIGHT INTO HIGHLANDS ROAD, LEFT INTO A Z BERMAN ROAD, RIGHT INTO IMPERIAL ROAD, LEFT INTO 1ST AVE, LEFT INTO TAXI RANK AT MITCHELLS PLAIN AND RETURN ALONG THE SAME ROUTE. E49 SITE B KHAYELITSHA - MITCHELLS PLAIN _____ FROM TAXI RANK AT SANLAM CENTRE SITE B KHAYELITSHA, LEFT INTO SULANI DRIVE. RIGHT INTO BONGA DRIVE, LEFT INTO PAMA ROAD, LEFT INTO MONGEZI TREET, LEFT INTO BONGA DRIVE, RIGHT INTO SPINE ROAD, RIGHT INTO SWARTKLIP ROAD, LEFT INTO IMPERIAL ROAD, LEFT INTO 1ST AVE, RIGHT INTO 4TH AVE, LEFT INTO TAXI RANK AT MITCHELLS PLAIN AND RETURN ALONG THE SAME ROUTE. E50 MACASSAR KHAYELITSHA - MITCHELLS PLAIN _____ FROM TAXI RANK AT NUWAYS MACASSAR KHAYELITSHA, RIGHT INTO FUKUTHA STRAAT, RIGHT INTO WALTER SISULU ROAD, LEFT INTO STEVE BIKO ROAD, RIGHT INTO SWARTKLIP ROAD, LEFT INTO KATDORING STREET, INTO 1ST AVE, LEFT INTO 4TH AVE, LEFT INTO TAXI RANK AT MITCHELLS PLAIN AND RETURN ALONG THE SAME ROUTE. ADDITIONAL AUTHORITY _____

L80 KHAYELITSHA - WILLOWVALE FROM TAXI RANK AT THE TREK GARAGE IN LANSDOWNE ROAD KHAYELITSHA, LEFT TNTO MEW WAY, LEFT ONTO R300, ONTO N1 ALONG N1 TO BEAUFORT WEST, INTO DONKIN STREET, RIGHT INTO VOORTREKKER STREET, INTO R61, ALONG R61 TO ABERDEEN, LEFT ONTO R57 TO GRAAFF REINET, THEN ALONG THE R61 TO QUEENSTOWN, COFIMVABA, TSOMO, NGQAMAKHWE, BUTTERWORTH, IDUTYWA STRAIGHT TO WILLOWVALE AND RETURN. 537 KHAYELITSHA - EAST LONDON _____ FROM THE TREK GARAGE IN LANSDOWNE ROAD KHAYELITSHA, LEFT INTO MEW WAY, LEFT ONTO N2, LEFT ONTO R300, ONTO N1, ALONG N1 UNTIL BEAUFORT WEST, RIGHT TNTO R61, ALONG R61 TOWARDS GRAAFF REINETTE, TURN RIGHT TO PORT ELIZABETH, THROUGH JANSENVILLE, SOMERSET EAST, ADELAIDE, FORT BEAUFORT, MADALA, ALICE. KING WILLIAMS TOWN TO EAST LONDON AND RETURN ALONG THE SAME ROUTE. C38 KHAYELITSHA - QUEENSTOWN _____ FROM THE TAXI RANK AT THE TREK GARAGE IN LANSDOWNE ROAD KHAYELITSHA, LEFT INTO MEW WAY, LEFT ONTO R300, ONTO N1, ALONG N1 TO BEAUFORT WEST, INTO DONKIN STREET, RIGHT INTO VOORTREKKER STREET, INTO R61, ALONG R61 TO ABERDEEN, LEFT ONTO R57 TO GRAAFF REINET, THEN ALONG THE R61 TO OUEENSTOWN, RIGHT INTO ROBERTSON ROAD, RIGHT INTO CALDERWOOD STREET TO TAXI RANK IN CALDERWOOD STREET QUEENSTOWN AND RETURN ALONG THE SAME ROUTE. F55 KHAYELITSHA - KING WILLIAMSTOWN FROM TAXI RANK AT THE TREK GARAGE IN KHAYELITSHA, INTO LANSDOWNE ROAD, LEFTINTO MEW WAY, RIGHT ONTO N2, ALONG N2 TO KING WILLIAMSTOWN AND RETURN ALONG THE SAME ROUTE. L79 KHAYELITSHA - LADY FRERE -------FROM TAXI RANK AT THE TREK GARAGE IN LANSDOWNE ROAD KHAYELITSHA, LEFT TNTO MEW WAY, LEFT ONTO R300, ONTO N1 ALONG N1 TO BEAUFORT WEST INTO DONKIN STREET, RIGHT INTO VOORTREKKER STREET, INTO R61, ALONG R61 TO ABERDEEN, LEFT ONTO R57 TO GRAAF REINET, THEN ALONG THE R61 TO QUEENSTOWN, STRAIGHT TO LADY FRERE AND RETURN THE SAME ROUTE. E9 KHAYELITSHA - EAST LONDON _____ FROM TAXI RANK AT THE TREK GARAGE IN KHAYELITSHA, INTO LANSDOWNE ROAD, LEFT INTO MEW WAY, RIGHT ONTO N2, ALONG N2 TO KING WILLIAMSTOWN, ALONG N2 TO THE AMALINDA OFF-RAMP IN EAST LONDON, PROCEED ALONG THE OFF-RAMP TO THE STOP STREET, TURN RIGHT INTO VOORTREKKER ROAD AND PROCEED ALONG VOORTREKKER ROAD WHICH BECOMES AMALINDA MAIN ROAD TO THE FRERE HOSPITAL, TURN RIGHT INTO LENNOX ROAD AND PROCEED TO THE 4 WAY STOP AT THE ORIENTAL PLAZA, PROCEED ALONG MILNER ROAD TO THE STOP STREET, TURN RIGHT INTO ST. JOHN'S ROAD TO THE ROBOT, THEN TURN LEFT INTO NORTH WEST EXPRESS WAY, PROCEED ALONG NORTH

WEST EXPRESS WAY WHICH BECOMES BUFFALO STREET, TURN INTO EAST LONDON TAXI CITY RANK AND RETURN. E98 KHAYELITSHA - UMTATA _____ FROM THE TAXI RANK AT THE TREK GARAGE IN LANSDOWNE ROAD KHAYELITSHA, LEFT INTO MEW WAY, LEFT ONTO R300, ONTO N1, ALONG N1 TO BEAUFORT WEST, INTO DONKIN STREET, RIGHT INTO VOORTREKKER STREET, INTO R61, ALONG R61 TO ABERDEEN, LEFT ONTO R57 TO GRAAFF REINET, THEN ALONG THE R61 TO QUEENSTOWN, RIGHT INTO ROBERTSON ROAD, RIGHT INTO CALDERWOOD STREET TO TAXI RANK IN CALDERWOOD STREET QUEENSTOWN, INTO R61 TO TAXI RANK IN UMTATA AND RETURN ALONG THE SAME ROUTE. 060 KHAYELITSHA - MDANTSANE _____. FROM KHAYELITSHA LEFT INTO MEW WAY, LEFT ONTO R300, RIGHT ONTO N1 ALONG Ν1 TO BEAUFORT WEST RIGHT ONTO R61 TO ABERDEEN, RIGHT ONTO R63 TO KEISKAMMAHOEK, PROCEED ALONG R352 TO TANDALA, LEFT ONTO N2 TO KING WILLIAMS TOWN, RIGHT INTO WELLINGTON STREET TO TAXI RANK IN KING WILLIAMS TOWN, MDANTSANE AND RETURN THE SAME ROUTE. 061 KHAYELITSHA - MDANTSANE _____ FROM KHAYELITSHA LEFT INTO MEW WAY, RIGHT ONTO N2, PAST SOMERSET WEST, GRABOUW, CALEDON, SWELLENDAM, RIVERSDALE, GEORGE, KNYSNA, HUMANSDORP, PORT ELIZABETH, GRAHAMSTOWN TO FISH RIVER NEAR PEDDIE AND RAY TO KING WILLIAMS TOWN MDANTSANE AND RETURN THE SAME ROUTE. E97 KHAYELITSHA - MDANTSANE _____ FROM TAXI RANK AT THE TREK GARAGE IN KHAYELITSHA, INTO LANSDOWNE ROAD, TEET INTO MEW WAY, RIGHT ONTO N2, ALONG N2 TO PORT ELIZABETH, INTO R72, ALONG R72 TO TAXI RANK IN MDANTSANE AND RETURN ALONG THE SAME ROUTE SUBJECT TO THE CONDITION THAT ON THE FORWARD JOURNEY NO PASSENGERS ARE PICKED -UP AFTER LEAVING KHAYELITSHA AND ON THE RETURN JOURNEY NO PASSENGERS ARE DROPPED-OFF BEFORE REACHING KHAYELITSHA. M51 KHAYELITSHA - MATATIELE _____ FROM TAXI RANK AT THE TREK GARAGE IN LANSDOWNE ROAD KHAYELITSHA, LEFT TNTO MEW-WAY, LEFT ONTO R300, ONTO N1 ALONG N1 TO BEAUFORT WEST, INTO DONKIN STREET, RIGHT INTO VOORTREKKER STREET, INTO R61 TO ABERDEEN, LEFT ONTO R57 TO GRAAF REINET, LEFT ONTO N10 TO MIDDELBURG, LEFT ONTO R58 TO STEYNSBURG, MOLTENO, DORDRECHT, ELLIOT, INDWE, MACLAER, MOUNT FLETCHER STRAIGHT TO MATATIELE AND RETURN THE SAME ROUTE. E20 KHAYELITSHA - TSOLO _____ FROM TAXI RANK AT THE TREK GARAGE KHAYELITSHA, INTO LANSDOWNE ROAD, LEFT INTO MEW WAY, LEFT ONTO N2, ALONG N2, LEFT ONTO R300 TOWARDS N1, ONTO N1, ALONG N1 TO RICHMOND, RIGHT ONTO R398, ALONG R398 TO MIDDELBURG, ONTO R56, ALONG R56 TO INDWE, RIGHT ONTO R396, ALONG R396 TO TAXI RANK AT TSOLO AND RETURN ALONG THE SAME ROUTE. F61 KHAYELITSHA - TELLE BRIDGE -------

FROM TAXI RANK AT TREK GARAGE IN LANSDOWNE ROAD KHAYELITSHA, LEFT INTO MEW WAY, LEFT ONTO N2, ALONG N2 TO R300, ONTO R300 TO N1, ONTO N1 TO COLESBERG, RIGHT ONTO R58 TO LADY GREY, RIGHT ONTO R393 TO STERKSPRUIT ONTO PALMIET ΑТ TELLE BRIDGE AND RETURN ALONG THE SAME ROUTE. KHAYELITSHA - EAST LONDON _____ FROM KHAYELITSHA, LEFT ONTO R300, ONTO N1, ALONG N1, TO BEAUFORT WEST, RIGHT INTO R61 TOWARDS GRAAF REINET, PEASTON, THROUGH JANSENVILLE, SOMERSET, BISHO, MDANTSANE, EAST LONDON AND RETURN THE SAME ROUTE. KHAYELITSHA - JOHNANNESBURG FROM KHAYELITSHA INTO MEW WAY, RIGHT INTO N2 LEFT TO R300 ONTO N1 ALONG Ν1 TO LAINGSBURG, BEAUFORT WEST STRAIGHT INTO N1, THREE SISTER, TURN LEFT N12 VICTORIA WEST BRITSTOWN, HOPE TOWN, BLOEMHOF, KIMBERLEY, WARRENTON, HOPSTAD, VENTERSDORP, POTCHEFSTROOM, JOHANNESBURG AND RETURN. OP.8248171. (2) ADONIS SAMUEL ZAMILE SZ ID NO 3702025245083. (3) DISTRICT: CAPE TOWN. POSTAL ADDRESS: 34331 FUMANI STREET, HARARE, KHAYELITSHA, 7784 C/O CODETA - KHAYELITSHA CODETA KUWAIT RANK; SOLOMON, TSHUKU AVE; TRUST FUND OFFICE, SITE C; KHAYELITSHA, 7784. (4) ADDITIONAL AUTHORITY, PERMIT NO. 1793520/0 FROM ADONIS SAMUEL ZAMILE SZ (15 X PASSENGERS, DISTRICT: CAPE TOWN). (5) 1 X 15 PASSENGERS. (6) THE CONVEYANCE OF OTHER. (7) AUTHORITY: Permit No. 1793520/0 EXISTING AUTHORITY DIE VERVOER VAN TAXI PASSENGERS THE CONVEYANCE OF TAXI PASSENERS C94 KHAYELITSHA - MITCHELL'S PLAIN ______ FROM TAXI RANK IN KHAYELITSHA , LEFT INTO SPINE ROAD, RIGHT INTO SWARTKLIP ROAD, INTO LUZUKO AND DRIFTSAND, INTO SWARTKLIP ROAD, RIGHT INTO IMPERIAL ROAD TO TOWN CENTRE MITCHELL 'S PLAIN AND RETURN ALONG THE SAME ROUTE . E47 KUWAIT KHAYELITSHA - MITCHELL'S PLAIN _____ FROM THE TAXI RANK IN KUWAIT KHAYELITSHA, RIGHT INTO SOLOMON TSHUKU DRIVE, RIGHT INTO LANSDOWN ROAD, RIGHT INTO MEW WAY, RIGHT INTO SPINE ROAD, RIGHT INTO AZ BERMA ROAD, LEFT INTO IMPERIAL ROAD, LEFT INTO 1ST AVE, LEFT INTO TAXI RANK AT MITCHELL'S PLAIN AND RETURN ALONG THE SAME ROUTE . E79 KUWAIT - HARARE FROM TAXI RANK IN SITE C KUWAIT, LEFT INTO SOLOMON TSHUKU STREET, LEFT TNTO MAPHONGWANA AVENUE, RIGHT INTO LANSDOWNE ROAD, INTO LUZUKO AND DRIFTSAND, INTO OLD FAURE ROAD, BACK INTO KUSANA ROAD, RIGHT INTO MAKABENI ROAD, LEFT INTO SPINE ROAD, LEFT INTO NTLAZANE ROAD, RIGHT INTO STEVE BIKO ROAD, LEFT INTO BUKWAYO ROAD, RIGHT INTO NCUMO ROAD, RIGHT INTO FUNZA STREET, INTO KUYASA, INTO WALTER SISULU ROAD, INTO MAKAYA OSCAR MPETHA, INTO TAMBO ROAD,

INTO BATANDWA NDONDO ROAD TO HARARE AND RETURN ALONG THE SAME ROUTE . E80 KUWAIT -MAKAZA FROM TAXI RANK IN SITE C KUWAIT , LEFT INTO SOLOMON TSHUKU STREET, LEFT INTO MAPHONGWANA AVE, RIGHT INTO LANSDOWNE ROAD, INTO LUZOKO AND DRIFTSAND. INTO OLD FAURE ROAD, BACK INTO LANSDOWNE ROAD, RIGHT INTO MEW WAY, LEFT INTO PAMA ROAD, RIGHT INTO KUSANA ROAD, RIGHT INTO MAKABENI ROAD, LEFT INTO SPINE ROAD, INTO LWANDLE DRIVE, INTO ALBERTINA SISULU, INTO MONGEZI ROAD, INTO LAWULO, RIGHT INTO LANSDOWNE ROAD, INTO TUTU AVE, RIGHT INTO LINDELA ROAD TO MAKAZA AND RETURN ALONG THE SAME ROUTE . E81 KUWAIT - MACASSAR ------FROM TAXI RANK IN SITE C KUWAIT, RIGHT INTO SOLOMON TSHUKU STREET, LEFT INTO LANDSDOWNE ROAD, RIGHT INTO MEW WAY, LEFT INTO PAMA ROAD, LEFT INTO BONGA DRIVE (M45) , INTO SULANI DRIVE , INTO NYATHI AVE, INTO LANSDOWNE ROAD, RIGHT INTO FUKUTHA ROAD, INTO CEKECHA ROAD TO MACASSAR AND RETURN ALONG THE SAME ROUTE . ADDITIONAL AUTHORITY _____ L80 KHAYELITSHA - WILLOWVALE FROM TAXI RANK AT THE TREK GARAGE IN LANSDOWNE ROAD KHAYELITSHA, LEFT INTO MEW WAY, LEFT ONTO R300, ONTO N1 ALONG N1 TO BEAUFORT WEST, INTO DONKIN STREET, RIGHT INTO VOORTREKKER STREET, INTO R61, ALONG R61 TO ABERDEEN, LEFT ONTO R57 TO GRAAFF REINET, THEN ALONG THE R61 TO QUEENSTOWN, COFIMVABA, TSOMO, NGQAMAKHWE, BUTTERWORTH, IDUTYWA STRAIGHT TO WILLOWVALE AND RETURN. 537 KHAYELITSHA - EAST LONDON FROM THE TREK GARAGE IN LANSDOWNE ROAD KHAYELITSHA, LEFT INTO MEW WAY, LEFT ONTO N2, LEFT ONTO R300, ONTO N1, ALONG N1 UNTIL BEAUFORT WEST, RIGHT INTO R61, ALONG R61 TOWARDS GRAAFF REINETTE, TURN RIGHT TO PORT ELIZABETH, THROUGH JANSENVILLE, SOMERSET EAST, ADELAIDE, FORT BEAUFORT, MADALA, ALTCE. KING WILLIAMS TOWN TO EAST LONDON AND RETURN ALONG THE SAME ROUTE. C38 KHAYELITSHA - QUEENSTOWN _____ FROM THE TAXI RANK AT THE TREK GARAGE IN LANSDOWNE ROAD KHAYELITSHA, LEFT INTO MEW WAY, LEFT ONTO R300, ONTO N1, ALONG N1 TO BEAUFORT WEST, INTO DONKIN STREET, RIGHT INTO VOORTREKKER STREET, INTO R61, ALONG R61 TO ABERDEEN, LEFT ONTO R57 TO GRAAFF REINET, THEN ALONG THE R61 TO QUEENSTOWN, RIGHT INTO ROBERTSON ROAD, RIGHT INTO CALDERWOOD STREET TO TAXI RANK IN CALDERWOOD STREET QUEENSTOWN AND RETURN ALONG THE SAME ROUTE. F55 KHAYELITSHA - KING WILLIAMSTOWN _____ FROM TAXI RANK AT THE TREK GARAGE IN KHAYELITSHA, INTO LANSDOWNE ROAD, LEFT INTO MEW WAY, RIGHT ONTO N2, ALONG N2 TO KING WILLIAMSTOWN AND RETURN ALONG THE SAME ROUTE. L79 KHAYELITSHA - LADY FRERE

-------FROM TAXI RANK AT THE TREK GARAGE IN LANSDOWNE ROAD KHAYELITSHA, LEFT TNTO MEW WAY, LEFT ONTO R300, ONTO N1 ALONG N1 TO BEAUFORT WEST INTO DONKIN STREET, RIGHT INTO VOORTREKKER STREET, INTO R61, ALONG R61 TO ABERDEEN, LEFT ONTO R57 TO GRAAF REINET, THEN ALONG THE R61 TO QUEENSTOWN, STRAIGHT TO LADY FRERE AND RETURN THE SAME ROUTE. E9 KHAYELITSHA - EAST LONDON _____ FROM TAXI RANK AT THE TREK GARAGE IN KHAYELITSHA, INTO LANSDOWNE ROAD, LEFT INTO MEW WAY, RIGHT ONTO N2, ALONG N2 TO KING WILLIAMSTOWN, ALONG N2 TO THE AMALINDA OFF-RAMP IN EAST LONDON, PROCEED ALONG THE OFF-RAMP TO THE STOP STREET, TURN RIGHT INTO VOORTREKKER ROAD AND PROCEED ALONG VOORTREKKER ROAD WHICH BECOMES AMALINDA MAIN ROAD TO THE FRERE HOSPITAL, TURN RIGHT INTO LENNOX ROAD AND PROCEED TO THE 4 WAY STOP AT THE ORIENTAL PLAZA, PROCEED ALONG MILNER ROAD TO THE STOP STREET, TURN RIGHT INTO ST. JOHN'S ROAD TO THE ROBOT, THEN TURN LEFT INTO NORTH WEST EXPRESS WAY, PROCEED ALONG NORTH WEST EXPRESS WAY WHICH BECOMES BUFFALO STREET, TURN INTO EAST LONDON TAXI CITY RANK AND RETURN. E98 KHAYELITSHA - UMTATA _____ FROM THE TAXI RANK AT THE TREK GARAGE IN LANSDOWNE ROAD KHAYELITSHA, LEFT INTO MEW WAY, LEFT ONTO R300, ONTO N1, ALONG N1 TO BEAUFORT WEST, INTO DONKIN STREET, RIGHT INTO VOORTREKKER STREET, INTO R61, ALONG R61 TO ABERDEEN, LEFT ONTO R57 TO GRAAFF REINET, THEN ALONG THE R61 TO OUEENSTOWN, RIGHT INTO ROBERTSON ROAD, RIGHT INTO CALDERWOOD STREET TO TAXI RANK IN CALDERWOOD STREET QUEENSTOWN, INTO R61 TO TAXI RANK IN UMTATA AND RETURN ALONG THE SAME ROUTE. 060 KHAYELITSHA - MDANTSANE FROM KHAYELITSHA LEFT INTO MEW WAY, LEFT ONTO R300, RIGHT ONTO N1 ALONG Ν1 TO BEAUFORT WEST RIGHT ONTO R61 TO ABERDEEN, RIGHT ONTO R63 TO KEISKAMMAHOEK, PROCEED ALONG R352 TO TANDALA, LEFT ONTO N2 TO KING WILLIAMS TOWN, RIGHT INTO WELLINGTON STREET TO TAXI RANK IN KING WILLIAMS TOWN, MDANTSANE AND RETURN THE SAME ROUTE. 061 KHAYELITSHA - MDANTSANE _____ FROM KHAYELITSHA LEFT INTO MEW WAY, RIGHT ONTO N2, PAST SOMERSET WEST, GRABOUW, CALEDON, SWELLENDAM, RIVERSDALE, GEORGE, KNYSNA, HUMANSDORP, PORT ELIZABETH, GRAHAMSTOWN TO FISH RIVER NEAR PEDDIE AND RAY TO KING WILLIAMS TOWN MDANTSANE AND RETURN THE SAME ROUTE. E97 KHAYELITSHA - MDANTSANE FROM TAXI RANK AT THE TREK GARAGE IN KHAYELITSHA, INTO LANSDOWNE ROAD, LEFT INTO MEW WAY, RIGHT ONTO N2, ALONG N2 TO PORT ELIZABETH, INTO R72, ALONG R72 TO TAXI RANK IN MDANTSANE AND RETURN ALONG THE SAME ROUTE SUBJECT TO THE CONDITION THAT ON THE FORWARD JOURNEY NO PASSENGERS ARE PICKED -UP AFTER LEAVING KHAYELITSHA AND ON THE RETURN JOURNEY NO PASSENGERS ARE DROPPED-OFF BEFORE REACHING KHAYELITSHA.

M51 KHAYELITSHA - MATATIELE _____ FROM TAXI RANK AT THE TREK GARAGE IN LANSDOWNE ROAD KHAYELITSHA, LEFT TNTO MEW-WAY, LEFT ONTO R300, ONTO N1 ALONG N1 TO BEAUFORT WEST, INTO DONKIN STREET, RIGHT INTO VOORTREKKER STREET, INTO R61 TO ABERDEEN, LEFT ONTO R57 TO GRAAF REINET, LEFT ONTO N10 TO MIDDELBURG, LEFT ONTO R58 TO STEYNSBURG, MOLTENO, DORDRECHT, ELLIOT, INDWE, MACLAER, MOUNT FLETCHER STRAIGHT TO MATATIELE AND RETURN THE SAME ROUTE. E20 KHAYELITSHA - TSOLO _____ FROM TAXI RANK AT THE TREK GARAGE KHAYELITSHA, INTO LANSDOWNE ROAD, LEFT INTO MEW WAY, LEFT ONTO N2, ALONG N2, LEFT ONTO R300 TOWARDS N1, ONTO N1, ALONG N1 TO RICHMOND, RIGHT ONTO R398, ALONG R398 TO MIDDELBURG, ONTO R56, ALONG R56 TO INDWE, RIGHT ONTO R396, ALONG R396 TO TAXI RANK AT TSOLO AND RETURN ALONG THE SAME ROUTE. F61 KHAYELITSHA - TELLE BRIDGE _____ FROM TAXI RANK AT TREK GARAGE IN LANSDOWNE ROAD KHAYELITSHA, LEFT INTO MEW WAY, LEFT ONTO N2, ALONG N2 TO R300, ONTO R300 TO N1, ONTO N1 TO COLESBERG, RIGHT ONTO R58 TO LADY GREY, RIGHT ONTO R393 TO STERKSPRUIT ONTO PALMIET AТ TELLE BRIDGE AND RETURN ALONG THE SAME ROUTE. KHAYELITSHA - EAST LONDON FROM KHAYELITSHA, LEFT ONTO R300, ONTO N1, ALONG N1, TO BEAUFORT WEST, RIGHT INTO R61 TOWARDS GRAAF REINET, PEASTON, THROUGH JANSENVILLE, SOMERSET, BISHO, MDANTSANE, EAST LONDON AND RETURN THE SAME ROUTE. KHAYELITSHA - JOHNANNESBURG _____ FROM KHAYELITSHA INTO MEW WAY, RIGHT INTO N2 LEFT TO R300 ONTO N1 ALONG N1TO LAINGSBURG, BEAUFORT WEST STRAIGHT INTO N1, THREE SISTER, TURN LEFT N12 VICTORIA WEST BRITSTOWN, HOPE TOWN, BLOEMHOF, KIMBERLEY, WARRENTON, HOPSTAD, VENTERSDORP, POTCHEFSTROOM, JOHANNESBURG AND RETURN. OP.8248174. (2) VELEMAN MZWABANTU FREEMAN MF ID NO 5505095656081. (3) DISTRICT: WYNBERG. POSTAL ADDRESS: ROOM Q 502 MATHABA CRESCENT, SITE B, KHAYELITSHA, 7784 C/O CODETA - KHAYELITSHA CODETA KUWAIT RANK; SOLOMON, TSHUKU AVE; TRUST FUND OFFICE, SITE C; KHAYELITSHA, 7784. (4) ADDITIONAL AUTHORITY, PERMIT NO. 1629321/2 FROM VELEMAN MZWABANTU FREEMAN MF (15 X PASSENGERS, DISTRICT: WYNBERG). (5) 1 X 15 PASSENGERS. (6) THE CONVEYANCE OF TAXI PASSENGERS. (7) AUTHORITY: Permit No. 1629321/2 C94 KHAYELITSHA - MITCHELL'S PLAIN _____ FROM TAXI RANK IN KHAYELITSHA, LEFT INTO SPINE ROAD, RIGHT INTO SWARTKLIP ROAD, INTO LUZUKO AND DRIFTSAND, INTO SWARTKLIP ROAD, RIGHT INTO IMPERIAL ROAD TO TOWN CENTRE, MITCHELL'S PLAIN AND RETURN ALONG THE SAME ROUTE. E47 KUWAIT KHAYELITSHA - MITCHELL'S PLAIN

FROM THE TAXI RANK IN KUWAIT KHAYELITSHA, RIGHT INTO SOLOMON TSHUKU DRIVE, RIGHT INTO LANSDOWNE ROAD, RIGHT INTO MEW WAY, RIGHT INTO SPINE ROAD, RIGHT INTO AZ BERMAN ROAD, LEFT INTO IMPERIAL ROAD, LEFT INTO 1ST AVENUE, LEFT INTO TAXI RANK AT MITCHELL'S PLAIN AND RETURN ALONG THE SAME ROUTE. E48 KUWAIT KHAYELITSHA - MITCHELL'S PLAIN _____ FROM THE TAXI RANK IN KUWAIT KHAYELITSHA, RIGHT INTO SOLOMON TSHUKU DRIVE. LEFT INTO LANSDOWNE ROAD, LEFT INTO SWARTKLIP ROAD, RIGHT INTO HIGHLANDS ROAD, LEFT INTO AZ BERMAN ROAD, RIGHT INTO IMPERIAL ROAD, LEFT INTO 1ST AVENUE, LEFT INTO TAXI RANK AT MITCHELL'S PLAIN AND RETURN ALONG THE SAME ROUTE. E49 SITE B KHAYELITSHA - MITCHELL'S PLAIN -----FROM TAXI RANK AT SANLAM CENTRE, SITE B, KHAYELITSHA, LEFT INTO SULANI DRIVE, RIGHT INTO BONGA DRIVE, LEFT INTO PAMA ROAD, LEFT INTO MONGEZI STREET LEFT INTO BONGA DRIVE RIGHT INTO SPINE ROAD, RIGHT INTO SWARTKLIP ROAD, LEFT INTO IMPERIAL ROAD LEFT INTO 1ST AVE, RIGHT INTO 4TH AVE, LEFT INTO TAXI RANK AT MITCHELL'S PLAIN AND RETURN ALONG THE SAME ROUTE. E50 MACASSAR KHAYELITSHA - MITCHELL'S PLAIN _____ FROM TAXI RANK AT NUWAYS MACASSAR, KHAYELITSHA, RIGHT INTO FUKUTHA STREET, RIGHT INTO WALTER SISULU ROAD, LEFT INTO STEVE BIKO ROAD, RIGHT INTO SWARTKLIP ROAD, LEFT INTO KATDORING STREET, INTO 1ST AVE, LEFT INTO 4TH AVENUE, LEFT INTO TAXI RANK AT MITCHELL'S PLAIN AND RETURN ALONG THE SAME ROUTE. ADDITIONAL AUTHORITY ------L80 KHAYELITSHA - WILLOWVALE _____ FROM TAXI RANK AT THE TREK GARAGE IN LANSDOWNE ROAD KHAYELITSHA, LEFT INTO MEW WAY, LEFT ONTO R300, ONTO N1 ALONG N1 TO BEAUFORT WEST, INTO DONKIN STREET, RIGHT INTO VOORTREKKER STREET, INTO R61, ALONG R61 TO ABERDEEN, LEFT ONTO R57 TO GRAAFF REINET, THEN ALONG THE R61 TO QUEENSTOWN, COFIMVABA, TSOMO, NGQAMAKHWE, BUTTERWORTH, IDUTYWA STRAIGHT TO WILLOWVALE AND RETURN. 537 KHAYELITSHA - EAST LONDON _____ FROM THE TREK GARAGE IN LANSDOWNE ROAD KHAYELITSHA, LEFT INTO MEW WAY, LEFT ONTO N2, LEFT ONTO R300, ONTO N1, ALONG N1 UNTIL BEAUFORT WEST, RIGHT INTO R61, ALONG R61 TOWARDS GRAAFF REINETTE, TURN RIGHT TO PORT ELIZABETH, THROUGH JANSENVILLE, SOMERSET EAST, ADELAIDE, FORT BEAUFORT, MADALA, ALICE, KING WILLIAMS TOWN TO EAST LONDON AND RETURN ALONG THE SAME ROUTE. C38 KHAYELITSHA - QUEENSTOWN FROM THE TAXI RANK AT THE TREK GARAGE IN LANSDOWNE ROAD KHAYELITSHA, LEFT INTO MEW WAY, LEFT ONTO R300, ONTO N1, ALONG N1 TO BEAUFORT WEST, INTO DONKIN STREET, RIGHT INTO VOORTREKKER STREET, INTO R61, ALONG R61 TO ABERDEEN, LEFT ONTO R57 TO GRAAFF REINET, THEN ALONG THE R61 TO

QUEENSTOWN,

RIGHT INTO ROBERTSON ROAD, RIGHT INTO CALDERWOOD STREET TO TAXI RANK IN CALDERWOOD STREET QUEENSTOWN AND RETURN ALONG THE SAME ROUTE. F55 KHAYELITSHA - KING WILLIAMSTOWN _____ FROM TAXI RANK AT THE TREK GARAGE IN KHAYELITSHA, INTO LANSDOWNE ROAD, LEFT INTO MEW WAY, RIGHT ONTO N2, ALONG N2 TO KING WILLIAMSTOWN AND RETURN ALONG THE SAME ROUTE. L79 KHAYELITSHA - LADY FRERE _____ FROM TAXI RANK AT THE TREK GARAGE IN LANSDOWNE ROAD KHAYELITSHA, LEFT INTO MEW WAY, LEFT ONTO R300, ONTO N1 ALONG N1 TO BEAUFORT WEST INTO DONKIN STREET, RIGHT INTO VOORTREKKER STREET, INTO R61, ALONG R61 TO ABERDEEN, LEFT ONTO R57 TO GRAAF REINET, THEN ALONG THE R61 TO QUEENSTOWN, STRAIGHT TO LADY FRERE AND RETURN THE SAME ROUTE. E9 KHAYELITSHA - EAST LONDON FROM TAXI RANK AT THE TREK GARAGE IN KHAYELITSHA, INTO LANSDOWNE ROAD, LEFT INTO MEW WAY, RIGHT ONTO N2, ALONG N2 TO KING WILLIAMSTOWN, ALONG N2 TO THE AMALINDA OFF-RAMP IN EAST LONDON, PROCEED ALONG THE OFF-RAMP TO THE STOP STREET, TURN RIGHT INTO VOORTREKKER ROAD AND PROCEED ALONG VOORTREKKER ROAD WHICH BECOMES AMALINDA MAIN ROAD TO THE FRERE HOSPITAL, TURN RIGHT INTO LENNOX ROAD AND PROCEED TO THE 4 WAY STOP AT THE ORIENTAL PLAZA, PROCEED ALONG MILNER ROAD TO THE STOP STREET, TURN RIGHT INTO ST. JOHN'S ROAD TO THE ROBOT, THEN TURN LEFT INTO NORTH WEST EXPRESS WAY, PROCEED ALONG NORTH WEST EXPRESS WAY WHICH BECOMES BUFFALO STREET, TURN INTO EAST LONDON TAXI CITY RANK AND RETURN. E98 KHAYELITSHA - UMTATA _____ FROM THE TAXI RANK AT THE TREK GARAGE IN LANSDOWNE ROAD KHAYELITSHA, LEFT INTO MEW WAY, LEFT ONTO R300, ONTO N1, ALONG N1 TO BEAUFORT WEST, INTO DONKIN STREET, RIGHT INTO VOORTREKKER STREET, INTO R61, ALONG R61 TO ABERDEEN, LEFT ONTO R57 TO GRAAFF REINET, THEN ALONG THE R61 TO OUEENSTOWN, RIGHT INTO ROBERTSON ROAD, RIGHT INTO CALDERWOOD STREET TO TAXI RANK IN CALDERWOOD STREET QUEENSTOWN, INTO R61 TO TAXI RANK IN UMTATA AND RETURN ALONG THE SAME ROUTE. 060 KHAYELITSHA - MDANTSANE _____ FROM KHAYELITSHA LEFT INTO MEW WAY, LEFT ONTO R300, RIGHT ONTO N1 ALONG Ν1 TO BEAUFORT WEST RIGHT ONTO R61 TO ABERDEEN, RIGHT ONTO R63 TO KEISKAMMAHOEK, PROCEED ALONG R352 TO TANDALA, LEFT ONTO N2 TO KING WILLIAMS TOWN, RIGHT INTO WELLINGTON STREET TO TAXI RANK IN KING WILLIAMS TOWN, MDANTSANE AND RETURN THE SAME ROUTE. 061 KHAYELITSHA - MDANTSANE _____ FROM KHAYELITSHA LEFT INTO MEW WAY, RIGHT ONTO N2, PAST SOMERSET WEST, GRABOUW, CALEDON, SWELLENDAM, RIVERSDALE, GEORGE, KNYSNA, HUMANSDORP, PORT

ELIZABETH, GRAHAMSTOWN TO FISH RIVER NEAR PEDDIE AND RAY TO KING WILLIAMS

550 No. 35484

TOWN MDANTSANE AND RETURN THE SAME ROUTE. E97 KHAYELITSHA - MDANTSANE ------FROM TAXI RANK AT THE TREK GARAGE IN KHAYELITSHA, INTO LANSDOWNE ROAD, LEFT INTO MEW WAY, RIGHT ONTO N2, ALONG N2 TO PORT ELIZABETH, INTO R72, ALONG R72 TO TAXI RANK IN MDANTSANE AND RETURN ALONG THE SAME ROUTE SUBJECT TO THE CONDITION THAT ON THE FORWARD JOURNEY NO PASSENGERS ARE PICKED -UP AFTER LEAVING KHAYELITSHA AND ON THE RETURN JOURNEY NO PASSENGERS ARE DROPPED-OFF BEFORE REACHING KHAYELITSHA. M51 KHAYELITSHA - MATATIELE _____ FROM TAXI RANK AT THE TREK GARAGE IN LANSDOWNE ROAD KHAYELITSHA, LEFT INTO MEW-WAY, LEFT ONTO R300, ONTO N1 ALONG N1 TO BEAUFORT WEST, INTO DONKIN STREET, RIGHT INTO VOORTREKKER STREET, INTO R61 TO ABERDEEN, LEFT ONTO R57 TO GRAAF REINET, LEFT ONTO N10 TO MIDDELBURG, LEFT ONTO R58 TO STEYNSBURG, MOLTENO, DORDRECHT, ELLIOT, INDWE, MACLAER, MOUNT FLETCHER STRAIGHT TO MATATIELE AND RETURN THE SAME ROUTE. E20 KHAYELITSHA - TSOLO _____ FROM TAXI RANK AT THE TREK GARAGE KHAYELITSHA, INTO LANSDOWNE ROAD, LEFT INTO MEW WAY, LEFT ONTO N2, ALONG N2, LEFT ONTO R300 TOWARDS N1, ONTO N1, ALONG N1 TO RICHMOND, RIGHT ONTO R398, ALONG R398 TO MIDDELBURG, ONTO R56, ALONG R56 TO INDWE, RIGHT ONTO R396, ALONG R396 TO TAXI RANK AT TSOLO AND RETURN ALONG THE SAME ROUTE. F61 KHAYELITSHA - TELLE BRIDGE FROM TAXI RANK AT TREK GARAGE IN LANSDOWNE ROAD KHAYELITSHA, LEFT INTO MEW WAY, LEFT ONTO N2, ALONG N2 TO R300, ONTO R300 TO N1, ONTO N1 TO COLESBERG, RIGHT ONTO R58 TO LADY GREY, RIGHT ONTO R393 TO STERKSPRUIT ONTO PALMIET AΤ TELLE BRIDGE AND RETURN ALONG THE SAME ROUTE. KHAYELITSHA - EAST LONDON ------FROM KHAYELITSHA, LEFT ONTO R300, ONTO N1, ALONG N1, TO BEAUFORT WEST, RIGHT INTO R61 TOWARDS GRAAF REINET, PEASTON, THROUGH JANSENVILLE, SOMERSET, BISHO, MDANTSANE, EAST LONDON AND RETURN THE SAME ROUTE. KHAYELITSHA - JOHNANNESBURG _____ FROM KHAYELITSHA INTO MEW WAY, RIGHT INTO N2 LEFT TO R300 ONTO N1 ALONG Ν1 TO LAINGSBURG, BEAUFORT WEST STRAIGHT INTO N1, THREE SISTER, TURN LEFT N12 VICTORIA WEST BRITSTOWN, HOPE TOWN, BLOEMHOF, KIMBERLEY, WARRENTON, HOPSTAD, VENTERSDORP, POTCHEFSTROOM, JOHANNESBURG AND RETURN. OP.8248175. (2) MLONYENI PATRICK THEMBEKILE PT ID NO 6002245762083. (3) DISTRICT: WYNBERG. POSTAL ADDRESS: 37768 HLOLA STREET, HARARE, KHAYELITSHA, 7784 C/O CODETA - KHAYELITSHA CODETA KUWAIT RANK; SOLOMON, TSHUKU AVE; TRUST FUND OFFICE, SITE C; KHAYELITSHA, 7784. (4) ADDITIONAL AUTHORITY, PERMIT NO. 1509919/10 FROM MLONYENI PATRICK THEMBEKILE PT (15

X PASSENGERS, DISTRICT: WYNBERG). (5) 1 X 15 PASSENGERS. (6) THE CONVEYANCE OF TAXI PASSENGERS. (7) AUTHORITY: Permit No. 1509919/10 E47 - KUWAIT KHAYELITSHA - MITCHELLS' PLAIN ***** FROM THE TAXI RANK IN KUWAIT KHAYELITSHA, RIGHT INTO SOLOMON TSHUKU DRIVE, RIGHT INTO LANSDOWNE ROAD, RIGHT INTO MEW WAY, RIGHT INTO SPINE ROAD, RIGHT INTO A Z BERMAN ROAD, LEFT INTO IMPERIAL ROAD, LEFT INTO 1ST AVE, LEFT INTO TAXIR ANK AT MITCHELL'S PLAIN AND RETURN ALONG THE SAME ROUTE. E48 - KUWAIT KHAYELITSHA - MITCHELL'S PLAIN FROM THE TAXI RANK IN KUWAIT KHAYELITSHA, RIGHT INTO SOLOMON TSHUKU DRIVE, LEFT INTO LANSDOWNE ROAD, LEFT INTO SWARTKLIP ROAD, RIGHT INTO HIGHLANDS ROAD, LEFT INTO A Z BERMAN ROAD, RIGHT INTO IMPERIAL ROAD, LEFT INTO 1ST AVE, LEFT INTO TAXI RANK AT MITCHELL'S PLAIN AND RETURN ALONG THE SAME ROUTE. E49 - SITE B KHAYELITSHA - MITCHELL'S PLAIN FROM TAXI RANK AT SANLAM CENTRE SITE B KHAYELITSHA, LEFT INTO SULANI DRIVE, RIGHT INTO BONGA DRIVE, LEFT INTO PAMA ROAD, LEFT INTO MONGEZI STREET, LEFT INTO BONGA DRIVE, RIGHT INTO SPINE ROAD, RIGHT INTO SWARTKLIP ROAD, LEFT INTO IMPERIAL ROAD, LEFT INTO 1ST AVE, RIGHT INTO 4TH AVE, LEFT INTO TAXI RANK AT MITCHELL'S PLAIN AND RETURN ALONG THE SAME ROUTE. E50 - MACASSAR KHAYELITSHA - MITCHELL'S PLAIN ***** FROM TAXI RANK AT NUWAYS MACASSAR KHAYELITSHA, RIGHT INTO FUKUTHA STRAAT, RIGHT INTO WALTER SISULU ROAD, LEFT INTO STEVE BIKO ROAD, RIGHT INTO SWARTKLIP ROAD, LEFT INTO KATDORING STREET, INTO 1ST AVE, LEFT INTO 4TH AVE, LEFT INTO TAXI RANK AT MITCHELL'S PLAIN AND RETURN ALONG THE SAME ROUTE. ADDITIONAL AUTHORITY L80 KHAYELITSHA - WILLOWVALE -------FROM TAXI RANK AT THE TREK GARAGE IN LANSDOWNE ROAD KHAYELITSHA, LEFT TNTO MEW WAY, LEFT ONTO R300, ONTO N1 ALONG N1 TO BEAUFORT WEST, INTO DONKIN STREET, RIGHT INTO VOORTREKKER STREET, INTO R61, ALONG R61 TO ABERDEEN, LEFT ONTO R57 TO GRAAFF REINET, THEN ALONG THE R61 TO QUEENSTOWN, COFIMVABA, TSOMO, NGQAMAKHWE, BUTTERWORTH, IDUTYWA STRAIGHT TO WILLOWVALE AND RETURN. 537 KHAYELITSHA - EAST LONDON ------FROM THE TREK GARAGE IN LANSDOWNE ROAD KHAYELITSHA, LEFT INTO MEW WAY, LEFT ONTO N2, LEFT ONTO R300, ONTO N1, ALONG N1 UNTIL BEAUFORT WEST, RIGHT TNTO R61, ALONG R61 TOWARDS GRAAFF REINETTE, TURN RIGHT TO PORT ELIZABETH, THROUGH JANSENVILLE, SOMERSET EAST, ADELAIDE, FORT BEAUFORT, MADALA, ALICE, KING WILLIAMS TOWN TO EAST LONDON AND RETURN ALONG THE SAME ROUTE. C38 KHAYELITSHA - QUEENSTOWN _____

FROM THE TAXI RANK AT THE TREK GARAGE IN LANSDOWNE ROAD KHAYELITSHA, LEFT INTO MEW WAY, LEFT ONTO R300, ONTO N1, ALONG N1 TO BEAUFORT WEST, INTO DONKIN STREET, RIGHT INTO VOORTREKKER STREET, INTO R61, ALONG R61 TO ABERDEEN, LEFT ONTO R57 TO GRAAFF REINET, THEN ALONG THE R61 TO QUEENSTOWN, RIGHT INTO ROBERTSON ROAD, RIGHT INTO CALDERWOOD STREET TO TAXI RANK IN CALDERWOOD STREET QUEENSTOWN AND RETURN ALONG THE SAME ROUTE. F55 KHAYELITSHA - KING WILLIAMSTOWN _____ FROM TAXI RANK AT THE TREK GARAGE IN KHAYELITSHA, INTO LANSDOWNE ROAD, LEFT INTO MEW WAY, RIGHT ONTO N2, ALONG N2 TO KING WILLIAMSTOWN AND RETURN ALONG THE SAME ROUTE. L79 KHAYELITSHA - LADY FRERE _____ FROM TAXI RANK AT THE TREK GARAGE IN LANSDOWNE ROAD KHAYELITSHA, LEFT TNTO MEW WAY, LEFT ONTO R300, ONTO N1 ALONG N1 TO BEAUFORT WEST INTO DONKIN STREET, RIGHT INTO VOORTREKKER STREET, INTO R61, ALONG R61 TO ABERDEEN, LEFT ONTO R57 TO GRAAF REINET, THEN ALONG THE R61 TO QUEENSTOWN, STRAIGHT TO LADY FRERE AND RETURN THE SAME ROUTE. E9 KHAYELITSHA - EAST LONDON _____ FROM TAXI RANK AT THE TREK GARAGE IN KHAYELITSHA, INTO LANSDOWNE ROAD, LEFT INTO MEW WAY, RIGHT ONTO N2, ALONG N2 TO KING WILLIAMSTOWN, ALONG N2 TO THE AMALINDA OFF-RAMP IN EAST LONDON, PROCEED ALONG THE OFF-RAMP TO THE STOP STREET, TURN RIGHT INTO VOORTREKKER ROAD AND PROCEED ALONG VOORTREKKER ROAD WHICH BECOMES AMALINDA MAIN ROAD TO THE FRERE HOSPITAL, TURN RIGHT INTO LENNOX ROAD AND PROCEED TO THE 4 WAY STOP AT THE ORIENTAL PLAZA, PROCEED ALONG MILNER ROAD TO THE STOP STREET, TURN RIGHT INTO ST. JOHN'S ROAD TO THE ROBOT, THEN TURN LEFT INTO NORTH WEST EXPRESS WAY, PROCEED ALONG NORTH WEST EXPRESS WAY WHICH BECOMES BUFFALO STREET, TURN INTO EAST LONDON TAXI CITY RANK AND RETURN. E98 KHAYELITSHA - UMTATA _____ FROM THE TAXI RANK AT THE TREK GARAGE IN LANSDOWNE ROAD KHAYELITSHA, LEFT INTO MEW WAY, LEFT ONTO R300, ONTO N1, ALONG N1 TO BEAUFORT WEST, INTO DONKIN STREET, RIGHT INTO VOORTREKKER STREET, INTO R61, ALONG R61 TO ABERDEEN, LEFT ONTO R57 TO GRAAFF REINET, THEN ALONG THE R61 TO QUEENSTOWN, RIGHT INTO ROBERTSON ROAD, RIGHT INTO CALDERWOOD STREET TO TAXI RANK IN CALDERWOOD STREET QUEENSTOWN, INTO R61 TO TAXI RANK IN UMTATA AND RETURN ALONG THE SAME ROUTE. 060 KHAYELITSHA - MDANTSANE _____ FROM KHAYELITSHA LEFT INTO MEW WAY, LEFT ONTO R300, RIGHT ONTO N1 ALONG Ν1 TO BEAUFORT WEST RIGHT ONTO R61 TO ABERDEEN, RIGHT ONTO R63 TO KEISKAMMAHOEK, PROCEED ALONG R352 TO TANDALA, LEFT ONTO N2 TO KING WILLIAMS TOWN, RIGHT INTO WELLINGTON STREET TO TAXI RANK IN KING WILLIAMS TOWN, MDANTSANE AND RETURN THE SAME ROUTE. 061 KHAYELITSHA - MDANTSANE

FROM KHAYELITSHA LEFT INTO MEW WAY, RIGHT ONTO N2, PAST SOMERSET WEST, GRABOUW, CALEDON, SWELLENDAM, RIVERSDALE, GEORGE, KNYSNA, HUMANSDORP, PORT ELIZABETH, GRAHAMSTOWN TO FISH RIVER NEAR PEDDIE AND RAY TO KING WILLIAMS TOWN MDANTSANE AND RETURN THE SAME ROUTE. E97 KHAYELITSHA - MDANTSANE _____ FROM TAXI RANK AT THE TREK GARAGE IN KHAYELITSHA, INTO LANSDOWNE ROAD, LEFT INTO MEW WAY, RIGHT ONTO N2, ALONG N2 TO PORT ELIZABETH, INTO R72, ALONG R72 TO TAXI RANK IN MDANTSANE AND RETURN ALONG THE SAME ROUTE SUBJECT TO THE CONDITION THAT ON THE FORWARD JOURNEY NO PASSENGERS ARE PICKED -UP AFTER LEAVING KHAYELITSHA AND ON THE RETURN JOURNEY NO PASSENGERS ARE DROPPED-OFF BEFORE REACHING KHAYELITSHA. M51 KHAYELITSHA - MATATIELE _____ FROM TAXI RANK AT THE TREK GARAGE IN LANSDOWNE ROAD KHAYELITSHA, LEFT TNTO MEW-WAY, LEFT ONTO R300, ONTO N1 ALONG N1 TO BEAUFORT WEST, INTO DONKIN STREET, RIGHT INTO VOORTREKKER STREET, INTO R61 TO ABERDEEN, LEFT ONTO R57 TO GRAAF REINET, LEFT ONTO N10 TO MIDDELBURG, LEFT ONTO R58 TO STEYNSBURG, MOLTENO, DORDRECHT, ELLIOT, INDWE, MACLAER, MOUNT FLETCHER STRAIGHT TO MATATIELE AND RETURN THE SAME ROUTE. E20 KHAYELITSHA - TSOLO _____ FROM TAXI RANK AT THE TREK GARAGE KHAYELITSHA, INTO LANSDOWNE ROAD, LEFT INTO MEW WAY, LEFT ONTO N2, ALONG N2, LEFT ONTO R300 TOWARDS N1, ONTO N1, ALONG N1 TO RICHMOND, RIGHT ONTO R398, ALONG R398 TO MIDDELBURG, ONTO R56, ALONG R56 TO INDWE, RIGHT ONTO R396, ALONG R396 TO TAXI RANK AT TSOLO AND RETURN ALONG THE SAME ROUTE. F61 KHAYELITSHA - TELLE BRIDGE _____ FROM TAXI RANK AT TREK GARAGE IN LANSDOWNE ROAD KHAYELITSHA, LEFT INTO MEW WAY, LEFT ONTO N2, ALONG N2 TO R300, ONTO R300 TO N1, ONTO N1 TO COLESBERG, RIGHT ONTO R58 TO LADY GREY, RIGHT ONTO R393 TO STERKSPRUIT ONTO PALMIET AТ TELLE BRIDGE AND RETURN ALONG THE SAME ROUTE. KHAYELITSHA - EAST LONDON _____ FROM KHAYELITSHA, LEFT ONTO R300, ONTO N1, ALONG N1, TO BEAUFORT WEST, RIGHT INTO R61 TOWARDS GRAAF REINET, PEASTON, THROUGH JANSENVILLE, SOMERSET, BISHO, MDANTSANE, EAST LONDON AND RETURN THE SAME ROUTE. KHAYELITSHA - JOHNANNESBURG _____ FROM KHAYELITSHA INTO MEW WAY, RIGHT INTO N2 LEFT TO R300 ONTO N1 ALONG Ν1 TO LAINGSBURG, BEAUFORT WEST STRAIGHT INTO N1, THREE SISTER, TURN LEFT N12 VICTORIA WEST BRITSTOWN, HOPE TOWN, BLOEMHOF, KIMBERLEY, WARRENTON, HOPSTAD, VENTERSDORP, POTCHEFSTROOM, JOHANNESBURG AND RETURN.

OP.8248176. (2) METUSO VICTOR SINDILE VS ID NO 6210145778089. (3) DISTRICT: WYNBERG. POSTAL ADDRESS: 1658 PUMIE CLOSE, NEW CROSS ROADS, NYANGA, 7755 C/O CODETA - KHAYELITSHA CODETA KUWAIT RANK; SOLOMON, TSHUKU AVE; TRUST FUND OFFICE, SITE C; KHAYELITSHA, 7784. (4) ADDITIONAL AUTHORITY, PERMIT NO. 1717421/2 FROM METUSO VICTOR SINDILE VS (13 X PASSENGERS, DISTRICT: WYNBERG). (5) 1 X 13 PASSENGERS. (6) THE CONVEYANCE OF TAXI PASSENGERS. (7) AUTHORITY: Permit No. 1717421/2 EXISTING AUTHORITY C94 KHAYELITSHA - MITCHELL'S PLAIN _____ FROM TAXI RANK IN KHAYELITSHA, LEFT INTO SPINE ROAD, RIGHT INTO SWARTKLIP ROAD, INTO LUZUKO AND DRIFTSAND, INTO SWARTKLIP ROAD, RIGHT INTO IMPERIAL ROAD TO TOWN CENTRE MITCHELLS PLAIN AND RETURN ALONG THE SAME ROUTE. E47 KUWAIT KHAYELITSHA - MITCHELL'S PLAIN _____ FROM THE TAXI RANK IN KUWAIT KHAYELITSHA, RIGHT INTO SOLOMON TSHUKU DRIVE. RIGHT INTO LASNSDOWNE ROAD, RIGHT INTO MEW WAY, RIGHT INTO SPINE ROAD, RIGHT INTO A Z BERMAN ROAD, LEFT INTO IMPERIAL ROAD, LEFT INTO 1ST AVE, LEFT INTO TAXI RANK AT MITCHELLS PLAIN AND RETURN ALONG THE SAME ROUTE. E48 KUWAIT KHAYELITSHA - MITCHELL'S PLAIN _____ FROM THE TAXI RANK IN KUWAIT KHAYELITSHA, RIGHT INTO SOLOMON TSHUKU DRIVE, LEFT INTO LASNSDOWNE ROAD, LEFT INTO SWARTKLIP ROAD, RIGHT INTO HIGHLANDS ROAD, LEFT INTO A Z BERMAN ROAD, RIGHT INTO IMPERIAL ROAD, LEFT INTO 1ST AVE, LEFT INTO TAXI RANK AT MITCHELLS PLAIN AND RETURN ALONG THE SAME ROUTE. E49 SITE B KHAYELISHA - MITCHELL'S PLAIN FROM TAXI RANK AT SANLAM CENTRE SITE B KHAYELITSHA, LEFT INTO SULANI DRIVE, RIGHT INTO BONGA DRIVE, LEFT INTO PAMA ROAD, LEFT INTO MONGEZI TREET, LEFT INTO BONGA DRIVE, RIGHT INTO SPINE ROAD, RIGHT INTO SWARTKLIP ROAD, LEFT INTO IMPERIAL ROAD, LEFT INTO 1ST AVE, RIGHT INTO 4TH AVE, LEFT INTO TAXI RANK AT MITCHELLS PLAIN AND RETURN ALONG THE SAME ROUTE. E50 MACASSAR KHAYELITSHA - MITCHELL'S PLAIN FROM TAXI RANK AT NUWAYS MACASSAR KHAYELITSHA, RIGHT INTO FUKUTHA STRAAT, RIGHT INTO WALTER SISULU ROAD, LEFT INTO STEVE BIKO ROAD, RIGHT INTO SWARTKLIP ROAD, LEFT INTO KATDORING STREET, INTO 1ST AVE, LEFT INTO 4TH AVE, LEFT INTO TAXI RANK AT MITCHELLS PLAIN AND RETURN ALONG THE SAME ROUTE. E51 TOWN TWO KHAYELITSHA - MITCHELL'S PLAIN _____ FROM TAXI RANK IN TOWN TWO KHAYELITSHA, RIGHT INTO LANSDOWNE ROAD, LEFT INTO SPINE ROAD, RIGHT INTO 1ST AVE, LEFT INTO NABOOM ROAD MITCHELLS PLATN AND RETURN ALONG THE SAME ROUTE. E52 LUZUKO RANK KHAYELITSHA - MITCHELL'S PLAIN FROM THE LUZUKO TAXI RANK KHAYELITSHA, RIGHT INTO SWARTKLIP ROAD, LEFT INTO SHERFIELD ROAD, INTO A Z BERMAN ROAD, RIGHT INTO 8TH AVE, LEFT INTO 1ST AVE, RIGHT INTO NABOOM ROAD MITCHELLS PLAIN AND RETURN ALONG THE SAME ROUTE .

E53 HARARE KHAYELITSHA - MITCHELL'S PLAIN _____ FROM TAXI RANK AT HARARE KHAYELITSHA, LEFT INTO NCUMO ROAD, LEFT INTO NTLAZANE ROAD, LEFT INTO NCUMO ROAD, RIGHT INTO BUKWAYO STREET, LEFT INTO STEVE BIKO ROAD, RIGHT INTO MEW WAY, LEFT INTO SPINE ROAD, RIGHT INTO 1ST AVE, LEFT INTO NABOOM ROAD MITCHELLS PLAIN AND RETURN ALONG THE SAME ROUTE. E54 MAKAYA KHAYELITSHA - MITCHELL'S PLAIN _____ FROM TAXI RANK AT MAKAYA KHAYELITSHA, RIGHT INTO OSCAR MPETA ROAD, RIGHT INTO JOE GQABI STREET, RIGHT INTO GOVAN MBEKI STREET, LEFT INTO OSCAR MPETA ROAD, RIGHT INTO THAMBO ROAD, LEFT INTO BATANDWA NDONDO ROAD, RIGHT INTO WALTER SISULU ROAD, LEFT INTO SPINE ROAD, RIGHT INTO 1ST AVE, LEFT INTO NABOOM ROAD MITCHELLS PLAIN AND RETURN ALONG THE SAME ROUTE. ADDITIONAL AUTHORITY ------L80 KHAYELITSHA - WILLOWVALE FROM TAXI RANK AT THE TREK GARAGE IN LANSDOWNE ROAD KHAYELITSHA, LEFT INTO MEW WAY, LEFT ONTO R300, ONTO N1 ALONG N1 TO BEAUFORT WEST, INTO DONKIN STREET, RIGHT INTO VOORTREKKER STREET, INTO R61, ALONG R61 TO ABERDEEN, LEFT ONTO R57 TO GRAAFF REINET, THEN ALONG THE R61 TO QUEENSTOWN, COFIMVABA, TSOMO, NGQAMAKHWE, BUTTERWORTH, IDUTYWA STRAIGHT TO WILLOWVALE AND RETURN. 537 KHAYELITSHA - EAST LONDON _____ FROM THE TREK GARAGE IN LANSDOWNE ROAD KHAYELITSHA, LEFT INTO MEW WAY, LEFT ONTO N2, LEFT ONTO R300, ONTO N1, ALONG N1 UNTIL BEAUFORT WEST, RIGHT INTO R61, ALONG R61 TOWARDS GRAAFF REINETTE, TURN RIGHT TO PORT ELIZABETH, THROUGH JANSENVILLE, SOMERSET EAST, ADELAIDE, FORT BEAUFORT, MADALA, ALICE. KING WILLIAMS TOWN TO EAST LONDON AND RETURN ALONG THE SAME ROUTE. C38 KHAYELITSHA - QUEENSTOWN _____ FROM THE TAXI RANK AT THE TREK GARAGE IN LANSDOWNE ROAD KHAYELITSHA, LEFT INTO MEW WAY, LEFT ONTO R300, ONTO N1, ALONG N1 TO BEAUFORT WEST, INTO DONKIN STREET, RIGHT INTO VOORTREKKER STREET, INTO R61, ALONG R61 TO ABERDEEN, LEFT ONTO R57 TO GRAAFF REINET, THEN ALONG THE R61 TO OUEENSTOWN, RIGHT INTO ROBERTSON ROAD, RIGHT INTO CALDERWOOD STREET TO TAXI RANK IN CALDERWOOD STREET QUEENSTOWN AND RETURN ALONG THE SAME ROUTE. F55 KHAYELITSHA - KING WILLIAMSTOWN _____ FROM TAXI RANK AT THE TREK GARAGE IN KHAYELITSHA, INTO LANSDOWNE ROAD, LEFT INTO MEW WAY, RIGHT ONTO N2, ALONG N2 TO KING WILLIAMSTOWN AND RETURN ALONG THE SAME ROUTE. L79 KHAYELITSHA - LADY FRERE _____ FROM TAXI RANK AT THE TREK GARAGE IN LANSDOWNE ROAD KHAYELITSHA, LEFT INTO MEW WAY, LEFT ONTO R300, ONTO N1 ALONG N1 TO BEAUFORT WEST INTO DONKIN

STREET, RIGHT INTO VOORTREKKER STREET, INTO R61, ALONG R61 TO ABERDEEN, LEFT ONTO R57 TO GRAAF REINET, THEN ALONG THE R61 TO QUEENSTOWN, STRAIGHT TO LADY FRERE AND RETURN THE SAME ROUTE. E9 KHAYELITSHA - EAST LONDON _____ FROM TAXI RANK AT THE TREK GARAGE IN KHAYELITSHA, INTO LANSDOWNE ROAD, LEFT INTO MEW WAY, RIGHT ONTO N2, ALONG N2 TO KING WILLIAMSTOWN, ALONG N2 TO THE AMALINDA OFF-RAMP IN EAST LONDON, PROCEED ALONG THE OFF-RAMP TO THE STOP STREET, TURN RIGHT INTO VOORTREKKER ROAD AND PROCEED ALONG VOORTREKKER ROAD WHICH BECOMES AMALINDA MAIN ROAD TO THE FRERE HOSPITAL, TURN RIGHT INTO LENNOX ROAD AND PROCEED TO THE 4 WAY STOP AT THE ORIENTAL PLAZA, PROCEED ALONG MILNER ROAD TO THE STOP STREET, TURN RIGHT INTO ST. JOHN'S ROAD TO THE ROBOT, THEN TURN LEFT INTO NORTH WEST EXPRESS WAY, PROCEED ALONG NORTH WEST EXPRESS WAY WHICH BECOMES BUFFALO STREET, TURN INTO EAST LONDON TAXI CITY RANK AND RETURN. E98 KHAYELITSHA - UMTATA _____ FROM THE TAXI RANK AT THE TREK GARAGE IN LANSDOWNE ROAD KHAYELITSHA, LEFT INTO MEW WAY, LEFT ONTO R300, ONTO N1, ALONG N1 TO BEAUFORT WEST, INTO DONKIN STREET, RIGHT INTO VOORTREKKER STREET, INTO R61, ALONG R61 TO ABERDEEN, LEFT ONTO R57 TO GRAAFF REINET, THEN ALONG THE R61 TO QUEENSTOWN, RIGHT INTO ROBERTSON ROAD, RIGHT INTO CALDERWOOD STREET TO TAXI RANK IN CALDERWOOD STREET QUEENSTOWN, INTO R61 TO TAXI RANK IN UMTATA AND RETURN ALONG THE SAME ROUTE. 060 KHAYELITSHA - MDANTSANE _____ FROM KHAYELITSHA LEFT INTO MEW WAY, LEFT ONTO R300, RIGHT ONTO N1 ALONG N1 TO BEAUFORT WEST RIGHT ONTO R61 TO ABERDEEN, RIGHT ONTO R63 TO KEISKAMMAHOEK, PROCEED ALONG R352 TO TANDALA, LEFT ONTO N2 TO KING WILLIAMS TOWN, RIGHT INTO WELLINGTON STREET TO TAXI RANK IN KING WILLIAMS TOWN, MDANTSANE AND RETURN THE SAME ROUTE. 061 KHAYELITSHA - MDANTSANE _____ FROM KHAYELITSHA LEFT INTO MEW WAY, RIGHT ONTO N2, PAST SOMERSET WEST, GRABOUW, CALEDON, SWELLENDAM, RIVERSDALE, GEORGE, KNYSNA, HUMANSDORP, PORT ELIZABETH, GRAHAMSTOWN TO FISH RIVER NEAR PEDDIE AND RAY TO KING WILLIAMS TOWN MDANTSANE AND RETURN THE SAME ROUTE. E97 KHAYELITSHA - MDANTSANE _____ FROM TAXI RANK AT THE TREK GARAGE IN KHAYELITSHA, INTO LANSDOWNE ROAD, LEFT INTO MEW WAY, RIGHT ONTO N2, ALONG N2 TO PORT ELIZABETH, INTO R72, ALONG R72 TO TAXI RANK IN MDANTSANE AND RETURN ALONG THE SAME ROUTE SUBJECT TO THE CONDITION THAT ON THE FORWARD JOURNEY NO PASSENGERS ARE PICKED -UP AFTER LEAVING KHAYELITSHA AND ON THE RETURN JOURNEY NO PASSENGERS ARE DROPPED-OFF BEFORE REACHING KHAYELITSHA. M51 KHAYELITSHA - MATATIELE _____ FROM TAXI RANK AT THE TREK GARAGE IN LANSDOWNE ROAD KHAYELITSHA, LEFT INTO

MEW-WAY, LEFT ONTO R300, ONTO N1 ALONG N1 TO BEAUFORT WEST, INTO DONKIN STREET, RIGHT INTO VOORTREKKER STREET, INTO R61 TO ABERDEEN, LEFT ONTO R57 TO GRAAF REINET, LEFT ONTO N10 TO MIDDELBURG, LEFT ONTO R58 TO STEYNSBURG, MOLTENO, DORDRECHT, ELLIOT, INDWE, MACLAER, MOUNT FLETCHER STRAIGHT TO MATATIELE AND RETURN THE SAME ROUTE. E20 KHAYELITSHA - TSOLO _____ FROM TAXI RANK AT THE TREK GARAGE KHAYELITSHA, INTO LANSDOWNE ROAD, LEFT INTO MEW WAY, LEFT ONTO N2, ALONG N2, LEFT ONTO R300 TOWARDS N1, ONTO N1, ALONG N1 TO RICHMOND, RIGHT ONTO R398, ALONG R398 TO MIDDELBURG, ONTO R56, ALONG R56 TO INDWE, RIGHT ONTO R396, ALONG R396 TO TAXI RANK AT TSOLO AND RETURN ALONG THE SAME ROUTE. F61 KHAYELITSHA - TELLE BRIDGE _____ FROM TAXI RANK AT TREK GARAGE IN LANSDOWNE ROAD KHAYELITSHA, LEFT INTO MEW WAY, LEFT ONTO N2, ALONG N2 TO R300, ONTO R300 TO N1, ONTO N1 TO COLESBERG, RIGHT ONTO R58 TO LADY GREY, RIGHT ONTO R393 TO STERKSPRUIT ONTO PALMIET AΤ TELLE BRIDGE AND RETURN ALONG THE SAME ROUTE. KHAYELITSHA - EAST LONDON ------FROM KHAYELITSHA, LEFT ONTO R300, ONTO N1, ALONG N1, TO BEAUFORT WEST, RIGHT INTO R61 TOWARDS GRAAF REINET, PEASTON, THROUGH JANSENVILLE, SOMERSET, BISHO, MDANTSANE, EAST LONDON AND RETURN THE SAME ROUTE. KHAYELITSHA - JOHNANNESBURG -------FROM KHAYELITSHA INTO MEW WAY, RIGHT INTO N2 LEFT TO R300 ONTO N1 ALONG N1 TO LAINGSBURG, BEAUFORT WEST STRAIGHT INTO N1, THREE SISTER, TURN LEFT N12 VICTORIA WEST BRITSTOWN, HOPE TOWN, BLOEMHOF, KIMBERLEY, WARRENTON, HOPSTAD, VENTERSDORP, POTCHEFSTROOM, JOHANNESBURG AND RETURN. OP.8248177. (2) MLONYENI PATRICK THEMBEKILE PT ID NO 6002245762083. (3) DISTRICT: WYNBERG. POSTAL ADDRESS: 37768 HLOLA STREET, HARARE, KHAYELITSHA, 7784 C/O CODETA - KHAYELITSHA CODETA KUWAIT RANK; SOLOMON, TSHUKU AVE; TRUST FUND OFFICE, SITE C; KHAYELITSHA, 7784. (4) ADDITIONAL AUTHORITY, PERMIT NO. 1734506/1 FROM MLONYENI PATRICK THEMBEKILE PT (15 X PASSENGERS, DISTRICT: WYNBERG). (5) 1 X 15 PASSENGERS. (6) THE CONVEYANCE OF TAXI PASSENGERS. (7) AUTHORITY: Permit No. 1734506/1 C94 KHAYELITSHA - MITCHELL'S PLAIN FROM TAXI RANK IN KHAYELITSHA, LEFT INTO SPINE ROAD, RIGHT INTO SWARTKLIP ROAD, INTO LUZUKO AND DRIFTSAND, INTO SWARTKLIP ROAD, RIGHT INTO IMPERIAL ROAD TO TOWN CENTRE MITCHELLS PLAIN AND RETURN ALONG THE SAME ROUTE. E47 KUWAIT KHAYELITSHA - MITCHELL'S PLAIN FROM THE TAXI RANK IN KUWAIT KHAYELITSHA, RIGHT INTO SOLOMON TSHUKU DRIVE. RIGHT INTO LASNSDOWNE ROAD, RIGHT INTO MEW WAY, RIGHT INTO SPINE ROAD, RIGHT INTO A Z BERMAN ROAD, LEFT INTO IMPERIAL ROAD, LEFT INTO 1ST AVE, LEFT INTO TAXI RANK AT MITCHELLS PLAIN AND RETURN ALONG THE SAME ROUTE.

E48 KUWAIT KHAYELITSHA - MITCHELL'S PLAIN _____ FROM THE TAXI RANK IN KUWAIT KHAYELITSHA, RIGHT INTO SOLOMON TSHUKU DRIVE, LEFT INTO LASNSDOWNE ROAD, LEFT INTO SWARTKLIP ROAD, RIGHT INTO HIGHLANDS ROAD, LEFT INTO A Z BERMAN ROAD, RIGHT INTO IMPERIAL ROAD, LEFT INTO 1ST AVE, LEFT INTO TAXI RANK AT MITCHELLS PLAIN AND RETURN ALONG THE SAME ROUTE. E49 SITE B KHAYELISHA - MITCHELL'S PLAIN _____ FROM TAXI RANK AT SANLAM CENTRE SITE B KHAYELITSHA, LEFT INTO SULANI DRIVE, RIGHT INTO BONGA DRIVE, LEFT INTO PAMA ROAD, LEFT INTO MONGEZI TREET, LEFT INTO BONGA DRIVE, RIGHT INTO SPINE ROAD, RIGHT INTO SWARTKLIP ROAD, LEFT INTO IMPERIAL ROAD, LEFT INTO 1ST AVE, RIGHT INTO 4TH AVE, LEFT INTO TAXI RANK AT MITCHELLS PLAIN AND RETURN ALONG THE SAME ROUTE. E50 MACASSAR KHAYELITSHA - MITCHELL'S PLAIN _____ FROM TAXI RANK AT NUWAYS MACASSAR KHAYELITSHA, RIGHT INTO FUKUTHA STRAAT, RIGHT INTO WALTER SISULU ROAD, LEFT INTO STEVE BIKO ROAD, RIGHT INTO SWARTKLIP ROAD, LEFT INTO KATDORING STREET, INTO 1ST AVE, LEFT INTO 4TH AVE, LEFT INTO TAXI RANK AT MITCHELLS PLAIN AND RETURN ALONG THE SAME ROUTE. E51 TOWN TWO KHAYELITSHA - MITCHELL'S PLAIN _____ FROM TAXI RANK IN TOWN TWO KHAYELITSHA, RIGHT INTO LANSDOWNE ROAD, LEFT INTO SPINE ROAD, RIGHT INTO 1ST AVE, LEFT INTO NABOOM ROAD MITCHELLS PLAIN AND RETURN ALONG THE SAME ROUTE. E52 LUZUKO RANK KHAYELITSHA - MITCHELL'S PLAIN _____ FROM THE LUZUKO TAXI RANK KHAYELITSHA, RIGHT INTO SWARTKLIP ROAD, LEFT INTO SHERFIELD ROAD, INTO A Z BERMAN ROAD, RIGHT INTO 8TH AVE, LEFT INTO 1ST AVE, RIGHT INTO NABOOM ROAD MITCHELLS PLAIN AND RETURN ALONG THE SAME ROUTE. E53 HARARE KHAYELITSHA - MITCHELL'S PLAIN _____ FROM TAXI RANK AT HARARE KHAYELITSHA, LEFT INTO NCUMO ROAD, LEFT INTO NTLAZANE ROAD, LEFT INTO NCUMO ROAD, RIGHT INTO BUKWAYO STREET, LEFT INTO STEVE BIKO ROAD, RIGHT INTO MEW WAY, LEFT INTO SPINE ROAD, RIGHT INTO 1ST AVE, LEFT INTO NABOOM ROAD MITCHELLS PLAIN AND RETURN ALONG THE SAME ROUTE. E54 MAKAYA KHAYELITSHA - MITCHELL'S PLAIN _____ FROM TAXI RANK AT MAKAYA KHAYELITSHA, RIGHT INTO OSCAR MPETA ROAD, RIGHT INTO JOE GQABI STREET, RIGHT INTO GOVAN MBEKI STREET, LEFT INTO OSCAR MPETA ROAD, RIGHT INTO THAMBO ROAD, LEFT INTO BATANDWA NDONDO ROAD, RIGHT INTO WALTER SISULU ROAD, LEFT INTO SPINE ROAD, RIGHT INTO 1ST AVE, LEFT INTO NABOOM ROAD MITCHELLS PLAIN AND RETURN ALONG THE SAME ROUTE. ADDITIONAL AUTHORITY _____ L80 KHAYELITSHA - WILLOWVALE _____ FROM TAXI RANK AT THE TREK GARAGE IN LANSDOWNE ROAD KHAYELITSHA, LEFT INTO

MEW WAY, LEFT ONTO R300, ONTO N1 ALONG N1 TO BEAUFORT WEST, INTO DONKIN STREET, RIGHT INTO VOORTREKKER STREET, INTO R61, ALONG R61 TO ABERDEEN, LEFT ONTO R57 TO GRAAFF REINET, THEN ALONG THE R61 TO QUEENSTOWN, COFIMVABA, TSOMO, NGQAMAKHWE, BUTTERWORTH, IDUTYWA STRAIGHT TO WILLOWVALE AND RETURN. 537 KHAYELITSHA - EAST LONDON _____ FROM THE TREK GARAGE IN LANSDOWNE ROAD KHAYELITSHA, LEFT INTO MEW WAY, LEFT ONTO N2, LEFT ONTO R300, ONTO N1, ALONG N1 UNTIL BEAUFORT WEST, RIGHT INTO R61, ALONG R61 TOWARDS GRAAFF REINETTE, TURN RIGHT TO PORT ELIZABETH, THROUGH JANSENVILLE, SOMERSET EAST, ADELAIDE, FORT BEAUFORT, MADALA, ALICE, KING WILLIAMS TOWN TO EAST LONDON AND RETURN ALONG THE SAME ROUTE. C38 KHAYELITSHA - QUEENSTOWN _____ FROM THE TAXI RANK AT THE TREK GARAGE IN LANSDOWNE ROAD KHAYELITSHA, LEFT INTO MEW WAY, LEFT ONTO R300, ONTO N1, ALONG N1 TO BEAUFORT WEST, INTO DONKIN STREET, RIGHT INTO VOORTREKKER STREET, INTO R61, ALONG R61 TO ABERDEEN, LEFT ONTO R57 TO GRAAFF REINET, THEN ALONG THE R61 TO QUEENSTOWN, RIGHT INTO ROBERTSON ROAD, RIGHT INTO CALDERWOOD STREET TO TAXI RANK IN CALDERWOOD STREET QUEENSTOWN AND RETURN ALONG THE SAME ROUTE. F55 KHAYELITSHA - KING WILLIAMSTOWN FROM TAXI RANK AT THE TREK GARAGE IN KHAYELITSHA, INTO LANSDOWNE ROAD, LEFT INTO MEW WAY, RIGHT ONTO N2, ALONG N2 TO KING WILLIAMSTOWN AND RETURN ALONG THE SAME ROUTE. L79 KHAYELITSHA - LADY FRERE _____ FROM TAXI RANK AT THE TREK GARAGE IN LANSDOWNE ROAD KHAYELITSHA, LEFT TNTO MEW WAY, LEFT ONTO R300, ONTO N1 ALONG N1 TO BEAUFORT WEST INTO DONKIN STREET, RIGHT INTO VOORTREKKER STREET, INTO R61, ALONG R61 TO ABERDEEN, LEFT ONTO R57 TO GRAAF REINET, THEN ALONG THE R61 TO QUEENSTOWN, STRAIGHT TO LADY FRERE AND RETURN THE SAME ROUTE. E9 KHAYELITSHA - EAST LONDON _____ FROM TAXI RANK AT THE TREK GARAGE IN KHAYELITSHA, INTO LANSDOWNE ROAD, LEFT INTO MEW WAY, RIGHT ONTO N2, ALONG N2 TO KING WILLIAMSTOWN, ALONG N2 TO THE AMALINDA OFF-RAMP IN EAST LONDON, PROCEED ALONG THE OFF-RAMP TO THE STOP STREET, TURN RIGHT INTO VOORTREKKER ROAD AND PROCEED ALONG VOORTREKKER ROAD WHICH BECOMES AMALINDA MAIN ROAD TO THE FRERE HOSPITAL, TURN RIGHT INTO LENNOX ROAD AND PROCEED TO THE 4 WAY STOP AT THE ORIENTAL PLAZA, PROCEED ALONG MILNER ROAD TO THE STOP STREET, TURN RIGHT INTO ST. JOHN'S ROAD TO THE ROBOT, THEN TURN LEFT INTO NORTH WEST EXPRESS WAY, PROCEED ALONG NORTH WEST EXPRESS WAY WHICH BECOMES BUFFALO STREET, TURN INTO EAST LONDON TAXI CITY RANK AND RETURN. E98 KHAYELITSHA - UMTATA _____

FROM THE TAXI RANK AT THE TREK GARAGE IN LANSDOWNE ROAD KHAYELITSHA, LEFT INTO MEW WAY, LEFT ONTO R300, ONTO N1, ALONG N1 TO BEAUFORT WEST, INTO DONKIN STREET, RIGHT INTO VOORTREKKER STREET, INTO R61, ALONG R61 TO ABERDEEN, LEFT ONTO R57 TO GRAAFF REINET, THEN ALONG THE R61 TO QUEENSTOWN, RIGHT INTO ROBERTSON ROAD, RIGHT INTO CALDERWOOD STREET TO TAXI RANK IN CALDERWOOD STREET QUEENSTOWN, INTO R61 TO TAXI RANK IN UMTATA AND RETURN ALONG THE SAME ROUTE. 060 KHAYELITSHA - MDANTSANE _____ FROM KHAYELITSHA LEFT INTO MEW WAY, LEFT ONTO R300, RIGHT ONTO N1 ALONG N1 TO BEAUFORT WEST RIGHT ONTO R61 TO ABERDEEN, RIGHT ONTO R63 TO KEISKAMMAHOEK, PROCEED ALONG R352 TO TANDALA, LEFT ONTO N2 TO KING WILLIAMS TOWN, RIGHT INTO WELLINGTON STREET TO TAXI RANK IN KING WILLIAMS TOWN, MDANTSANE AND RETURN THE SAME ROUTE. 061 KHAYELITSHA - MDANTSANE _____ FROM KHAYELITSHA LEFT INTO MEW WAY, RIGHT ONTO N2, PAST SOMERSET WEST, GRABOUW, CALEDON, SWELLENDAM, RIVERSDALE, GEORGE, KNYSNA, HUMANSDORP, PORT ELIZABETH, GRAHAMSTOWN TO FISH RIVER NEAR PEDDIE AND RAY TO KING WILLIAMS TOWN MDANTSANE AND RETURN THE SAME ROUTE. E97 KHAYELITSHA - MDANTSANE ------FROM TAXI RANK AT THE TREK GARAGE IN KHAYELITSHA, INTO LANSDOWNE ROAD, LEFT INTO MEW WAY, RIGHT ONTO N2, ALONG N2 TO PORT ELIZABETH, INTO R72, ALONG R72 TO TAXI RANK IN MDANTSANE AND RETURN ALONG THE SAME ROUTE SUBJECT TO THE CONDITION THAT ON THE FORWARD JOURNEY NO PASSENGERS ARE PICKED -UP AFTER LEAVING KHAYELITSHA AND ON THE RETURN JOURNEY NO PASSENGERS ARE DROPPED-OFF BEFORE REACHING KHAYELITSHA. M51 KHAYELITSHA - MATATIELE -------FROM TAXI RANK AT THE TREK GARAGE IN LANSDOWNE ROAD KHAYELITSHA, LEFT INTO MEW-WAY, LEFT ONTO R300, ONTO N1 ALONG N1 TO BEAUFORT WEST, INTO DONKIN STREET, RIGHT INTO VOORTREKKER STREET, INTO R61 TO ABERDEEN, LEFT ONTO R57 TO GRAAF REINET, LEFT ONTO N10 TO MIDDELBURG, LEFT ONTO R58 TO STEYNSBURG, MOLTENO, DORDRECHT, ELLIOT, INDWE, MACLAER, MOUNT FLETCHER STRAIGHT TO MATATIELE AND RETURN THE SAME ROUTE. E20 KHAYELITSHA - TSOLO _____ FROM TAXI RANK AT THE TREK GARAGE KHAYELITSHA, INTO LANSDOWNE ROAD, LEFT INTO MEW WAY, LEFT ONTO N2, ALONG N2, LEFT ONTO R300 TOWARDS N1, ONTO N1, ALONG N1 TO RICHMOND, RIGHT ONTO R398, ALONG R398 TO MIDDELBURG, ONTO R56, ALONG R56 TO INDWE, RIGHT ONTO R396, ALONG R396 TO TAXI RANK AT TSOLO AND RETURN ALONG THE SAME ROUTE. F61 KHAYELITSHA - TELLE BRIDGE _____ FROM TAXI RANK AT TREK GARAGE IN LANSDOWNE ROAD KHAYELITSHA, LEFT INTO MEW WAY, LEFT ONTO N2, ALONG N2 TO R300, ONTO R300 TO N1, ONTO N1 TO COLESBERG,

RIGHT ONTO R58 TO LADY GREY, RIGHT ONTO R393 TO STERKSPRUIT ONTO PALMIET ΑТ TELLE BRIDGE AND RETURN ALONG THE SAME ROUTE. KHAYELITSHA - EAST LONDON _____ FROM KHAYELITSHA, LEFT ONTO R300, ONTO N1, ALONG N1, TO BEAUFORT WEST, RIGHT INTO R61 TOWARDS GRAAF REINET, PEASTON, THROUGH JANSENVILLE, SOMERSET, BISHO, MDANTSANE, EAST LONDON AND RETURN THE SAME ROUTE. KHAYELITSHA - JOHNANNESBURG _____ FROM KHAYELITSHA INTO MEW WAY, RIGHT INTO N2 LEFT TO R300 ONTO N1 ALONG N1 TO LAINGSBURG, BEAUFORT WEST STRAIGHT INTO N1, THREE SISTER, TURN LEFT N12 VICTORIA WEST BRITSTOWN, HOPE TOWN, BLOEMHOF, KIMBERLEY, WARRENTON, HOPSTAD, VENTERSDORP, POTCHEFSTROOM, JOHANNESBURG AND RETURN. OP.8248178. (2) METUSO VICTOR SINDILE VS ID NO 6210145778089. (3) DISTRICT: WYNBERG. POSTAL ADDRESS: 1658 PUMIE CLOSE, NEW CROSS ROADS, NYANGA, 7755 C/O CODETA - KHAYELITSHA CODETA KUWAIT RANK; SOLOMON, TSHUKU AVE; TRUST FUND OFFICE, SITE C; KHAYELITSHA, 7784. (4) ADDITIONAL AUTHORITY, PERMIT NO. 1709512/4 FROM METUSO VICTOR SINDILE VS (13 X PASSENGERS, DISTRICT: WYNBERG). (5) 1 X 13 PASSENGERS. (6) THE CONVEYANCE OF TAXI PASSENGERS. (7) AUTHORITY: Permit No. 1709512/4 EXISTING AUTHORITY C94 KHAYELITSHA - MITCHELL'S PLAIN FROM TAXI RANK IN KHAYELITSHA, LEFT INTO SPINE ROAD, RIGHT INTO SWARTKLIP ROAD, INTO LUZUKO AND DRIFTSAND, INTO SWARTKLIP ROAD, RIGHT INTO IMPERIAL ROAD TO TOWN CENTRE MITCHELLS PLAIN AND RETURN ALONG THE SAME ROUTE. E47 KUWAIT KHAYELITSHA - MITCHELL'S PLAIN FROM THE TAXI RANK IN KUWAIT KHAYELITSHA, RIGHT INTO SOLOMON TSHUKU DRIVE, RIGHT INTO LASNSDOWNE ROAD, RIGHT INTO MEW WAY, RIGHT INTO SPINE ROAD, RIGHT INTO A Z BERMAN ROAD, LEFT INTO IMPERIAL ROAD, LEFT INTO 1ST AVE, LEFT INTO TAXI RANK AT MITCHELLS PLAIN AND RETURN ALONG THE SAME ROUTE. E48 KUWAIT KHAYELITSHA - MITCHELL'S PLAIN _____ FROM THE TAXI RANK IN KUWAIT KHAYELITSHA, RIGHT INTO SOLOMON TSHUKU DRIVE, LEFT INTO LASNSDOWNE ROAD, LEFT INTO SWARTKLIP ROAD, RIGHT INTO HIGHLANDS ROAD, LEFT INTO A Z BERMAN ROAD, RIGHT INTO IMPERIAL ROAD, LEFT INTO 1ST AVE, LEFT INTO TAXI RANK AT MITCHELLS PLAIN AND RETURN ALONG THE SAME ROUTE. E49 SITE B KHAYELISHA - MITCHELL'S PLAIN FROM TAXI RANK AT SANLAM CENTRE SITE B KHAYELITSHA, LEFT INTO SULANI DRIVE, RIGHT INTO BONGA DRIVE, LEFT INTO PAMA ROAD, LEFT INTO MONGEZI TREET, LEFT INTO BONGA DRIVE, RIGHT INTO SPINE ROAD, RIGHT INTO SWARTKLIP ROAD, LEFT INTO IMPERIAL ROAD, LEFT INTO 1ST AVE, RIGHT INTO 4TH AVE, LEFT INTO TAXI RANK AT MITCHELLS PLAIN AND RETURN ALONG THE SAME ROUTE. E50 MACASSAR KHAYELITSHA - MITCHELL'S PLAIN -----FROM TAXI RANK AT NUWAYS MACASSAR KHAYELITSHA, RIGHT INTO FUKUTHA STRAAT,

RIGHT INTO WALTER SISULU ROAD, LEFT INTO STEVE BIKO ROAD, RIGHT INTO SWARTKLIP ROAD, LEFT INTO KATDORING STREET, INTO 1ST AVE, LEFT INTO 4TH AVE, LEFT INTO TAXI RANK AT MITCHELLS PLAIN AND RETURN ALONG THE SAME ROUTE. E51 TOWN TWO KHAYELITSHA - MITCHELL'S PLAIN _____ FROM TAXI RANK IN TOWN TWO KHAYELITSHA, RIGHT INTO LANSDOWNE ROAD, LEFT INTO SPINE ROAD, RIGHT INTO 1ST AVE, LEFT INTO NABOOM ROAD MITCHELLS PLAIN AND RETURN ALONG THE SAME ROUTE. E52 LUZUKO RANK KHAYELITSHA - MITCHELL'S PLAIN -----FROM THE LUZUKO TAXI RANK KHAYELITSHA, RIGHT INTO SWARTKLIP ROAD, LEFT INTO SHERFIELD ROAD, INTO A Z BERMAN ROAD, RIGHT INTO 8TH AVE, LEFT INTO 1ST AVE, RIGHT INTO NABOOM ROAD MITCHELLS PLAIN AND RETURN ALONG THE SAME ROUTE. E53 HARARE KHAYELITSHA - MITCHELL'S PLAIN FROM TAXI RANK AT HARARE KHAYELITSHA, LEFT INTO NCUMO ROAD, LEFT INTO NTLAZANE ROAD, LEFT INTO NCUMO ROAD, RIGHT INTO BUKWAYO STREET, LEFT INTO STEVE BIKO ROAD, RIGHT INTO MEW WAY, LEFT INTO SPINE ROAD, RIGHT INTO 1ST AVE, LEFT INTO NABOOM ROAD MITCHELLS PLAIN AND RETURN ALONG THE SAME ROUTE. E54 MAKAYA KHAYELITSHA - MITCHELL'S PLAIN _____ FROM TAXI RANK AT MAKAYA KHAYELITSHA, RIGHT INTO OSCAR MPETA ROAD, RIGHT INTO JOE GQABI STREET, RIGHT INTO GOVAN MBEKI STREET, LEFT INTO OSCAR MPETA ROAD, RIGHT INTO THAMBO ROAD, LEFT INTO BATANDWA NDONDO ROAD, RIGHT INTO WALTER SISULU ROAD, LEFT INTO SPINE ROAD, RIGHT INTO 1ST AVE, LEFT INTO NABOOM ROAD MITCHELLS PLAIN AND RETURN ALONG THE SAME ROUTE. ADDITIONAL AUTHORITY _____ L80 KHAYELITSHA - WILLOWVALE _____ FROM TAXI RANK AT THE TREK GARAGE IN LANSDOWNE ROAD KHAYELITSHA, LEFT INTO MEW WAY, LEFT ONTO R300, ONTO N1 ALONG N1 TO BEAUFORT WEST, INTO DONKIN STREET, RIGHT INTO VOORTREKKER STREET, INTO R61, ALONG R61 TO ABERDEEN, LEFT ONTO R57 TO GRAAFF REINET, THEN ALONG THE R61 TO QUEENSTOWN, COFIMVABA, TSOMO, NGQAMAKHWE, BUTTERWORTH, IDUTYWA STRAIGHT TO WILLOWVALE AND RETURN. 537 KHAYELITSHA - EAST LONDON _____ FROM THE TREK GARAGE IN LANSDOWNE ROAD KHAYELITSHA, LEFT INTO MEW WAY, LEFT ONTO N2, LEFT ONTO R300, ONTO N1, ALONG N1 UNTIL BEAUFORT WEST, RIGHT TNTO R61, ALONG R61 TOWARDS GRAAFF REINETTE, TURN RIGHT TO PORT ELIZABETH, THROUGH JANSENVILLE, SOMERSET EAST, ADELAIDE, FORT BEAUFORT, MADALA, ALICE. KING WILLIAMS TOWN TO EAST LONDON AND RETURN ALONG THE SAME ROUTE. C38 KHAYELITSHA - QUEENSTOWN _____ FROM THE TAXI RANK AT THE TREK GARAGE IN LANSDOWNE ROAD KHAYELITSHA, LEFT INTO MEW WAY, LEFT ONTO R300, ONTO N1, ALONG N1 TO BEAUFORT WEST, INTO

DONKIN STREET, RIGHT INTO VOORTREKKER STREET, INTO R61, ALONG R61 TO ABERDEEN, LEFT ONTO R57 TO GRAAFF REINET, THEN ALONG THE R61 TO QUEENSTOWN, RIGHT INTO ROBERTSON ROAD, RIGHT INTO CALDERWOOD STREET TO TAXI RANK IN CALDERWOOD STREET QUEENSTOWN AND RETURN ALONG THE SAME ROUTE. F55 KHAYELITSHA - KING WILLIAMSTOWN FROM TAXI RANK AT THE TREK GARAGE IN KHAYELITSHA, INTO LANSDOWNE ROAD, LEFT INTO MEW WAY, RIGHT ONTO N2, ALONG N2 TO KING WILLIAMSTOWN AND RETURN ALONG THE SAME ROUTE. L79 KHAYELITSHA - LADY FRERE _____ FROM TAXI RANK AT THE TREK GARAGE IN LANSDOWNE ROAD KHAYELITSHA, LEFT TNTO MEW WAY, LEFT ONTO R300, ONTO N1 ALONG N1 TO BEAUFORT WEST INTO DONKIN STREET, RIGHT INTO VOORTREKKER STREET, INTO R61, ALONG R61 TO ABERDEEN, LEFT ONTO R57 TO GRAAF REINET, THEN ALONG THE R61 TO QUEENSTOWN, STRAIGHT TO LADY FRERE AND RETURN THE SAME ROUTE. E9 KHAYELITSHA - EAST LONDON _____ FROM TAXI RANK AT THE TREK GARAGE IN KHAYELITSHA, INTO LANSDOWNE ROAD, LEFT INTO MEW WAY, RIGHT ONTO N2, ALONG N2 TO KING WILLIAMSTOWN, ALONG N2 TO THE AMALINDA OFF-RAMP IN EAST LONDON, PROCEED ALONG THE OFF-RAMP TO THE STOP STREET, TURN RIGHT INTO VOORTREKKER ROAD AND PROCEED ALONG VOORTREKKER road WHICH BECOMES AMALINDA MAIN ROAD TO THE FRERE HOSPITAL, TURN RIGHT INTO LENNOX ROAD AND PROCEED TO THE 4 WAY STOP AT THE ORIENTAL PLAZA, PROCEED ALONG MILNER ROAD TO THE STOP STREET, TURN RIGHT INTO ST. JOHN'S ROAD TO THE ROBOT, THEN TURN LEFT INTO NORTH WEST EXPRESS WAY, PROCEED ALONG NORTH WEST EXPRESS WAY WHICH BECOMES BUFFALO STREET, TURN INTO EAST LONDON TAXI CITY RANK AND RETURN. E98 KHAYELITSHA - UMTATA _____ FROM THE TAXI RANK AT THE TREK GARAGE IN LANSDOWNE ROAD KHAYELITSHA, LEFT INTO MEW WAY, LEFT ONTO R300, ONTO N1, ALONG N1 TO BEAUFORT WEST, INTO DONKIN STREET, RIGHT INTO VOORTREKKER STREET, INTO R61, ALONG R61 TO ABERDEEN, LEFT ONTO R57 TO GRAAFF REINET, THEN ALONG THE R61 TO QUEENSTOWN, RIGHT INTO ROBERTSON ROAD, RIGHT INTO CALDERWOOD STREET TO TAXI RANK IN CALDERWOOD STREET QUEENSTOWN, INTO R61 TO TAXI RANK IN UMTATA AND RETURN ALONG THE SAME ROUTE. 060 KHAYELITSHA - MDANTSANE -------FROM KHAYELITSHA LEFT INTO MEW WAY, LEFT ONTO R300, RIGHT ONTO N1 ALONG Ν1 TO BEAUFORT WEST RIGHT ONTO R61 TO ABERDEEN, RIGHT ONTO R63 TO KEISKAMMAHOEK, PROCEED ALONG R352 TO TANDALA, LEFT ONTO N2 TO KING WILLIAMS TOWN, RIGHT INTO WELLINGTON STREET TO TAXI RANK IN KING WILLIAMS TOWN, MDANTSANE AND RETURN THE SAME ROUTE. 061 KHAYELITSHA - MDANTSANE -----FROM KHAYELITSHA LEFT INTO MEW WAY, RIGHT ONTO N2, PAST SOMERSET WEST,

GRABOUW, CALEDON, SWELLENDAM, RIVERSDALE, GEORGE, KNYSNA, HUMANSDORP, PORT ELIZABETH, GRAHAMSTOWN TO FISH RIVER NEAR PEDDIE AND RAY TO KING WILLIAMS TOWN MDANTSANE AND RETURN THE SAME ROUTE. E97 KHAYELITSHA - MDANTSANE _____ FROM TAXI RANK AT THE TREK GARAGE IN KHAYELITSHA, INTO LANSDOWNE ROAD, LEFT INTO MEW WAY, RIGHT ONTO N2, ALONG N2 TO PORT ELIZABETH, INTO R72, ALONG R72 TO TAXI RANK IN MDANTSANE AND RETURN ALONG THE SAME ROUTE SUBJECT TO THE CONDITION THAT ON THE FORWARD JOURNEY NO PASSENGERS ARE PICKED -UP AFTER LEAVING KHAYELITSHA AND ON THE RETURN JOURNEY NO PASSENGERS ARE DROPPED-OFF BEFORE REACHING KHAYELITSHA. M51 KHAYELITSHA - MATATIELE ------FROM TAXI RANK AT THE TREK GARAGE IN LANSDOWNE ROAD KHAYELITSHA, LEFT TNTO MEW-WAY, LEFT ONTO R300, ONTO N1 ALONG N1 TO BEAUFORT WEST, INTO DONKIN STREET, RIGHT INTO VOORTREKKER STREET, INTO R61 TO ABERDEEN, LEFT ONTO R57 TO GRAAF REINET, LEFT ONTO N10 TO MIDDELBURG, LEFT ONTO R58 TO STEYNSBURG, MOLTENO, DORDRECHT, ELLIOT, INDWE, MACLAER, MOUNT FLETCHER STRAIGHT TO MATATIELE AND RETURN THE SAME ROUTE. E20 KHAYELITSHA - TSOLO FROM TAXI RANK AT THE TREK GARAGE KHAYELITSHA, INTO LANSDOWNE ROAD, LEFT INTO MEW WAY, LEFT ONTO N2, ALONG N2, LEFT ONTO R300 TOWARDS N1, ONTO N1, ALONG N1 TO RICHMOND, RIGHT ONTO R398, ALONG R398 TO MIDDELBURG, ONTO R56, ALONG R56 TO INDWE, RIGHT ONTO R396, ALONG R396 TO TAXI RANK AT TSOLO AND RETURN ALONG THE SAME ROUTE. F61 KHAYELITSHA - TELLE BRIDGE _____ FROM TAXI RANK AT TREK GARAGE IN LANSDOWNE ROAD KHAYELITSHA, LEFT INTO MEW WAY, LEFT ONTO N2, ALONG N2 TO R300, ONTO R300 TO N1, ONTO N1 TO COLESBERG, RIGHT ONTO R58 TO LADY GREY, RIGHT ONTO R393 TO STERKSPRUIT ONTO PALMIET AΤ TELLE BRIDGE AND RETURN ALONG THE SAME ROUTE. KHAYELITSHA - EAST LONDON _____ FROM KHAYELITSHA, LEFT ONTO R300, ONTO N1, ALONG N1, TO BEAUFORT WEST, RIGHT INTO R61 TOWARDS GRAAF REINET, PEASTON, THROUGH JANSENVILLE, SOMERSET, BISHO, MDANTSANE, EAST LONDON AND RETURN THE SAME ROUTE. KHAYELITSHA - JOHNANNESBURG FROM KHAYELITSHA INTO MEW WAY, RIGHT INTO N2 LEFT TO R300 ONTO N1 ALONG Ν1 TO LAINGSBURG, BEAUFORT WEST STRAIGHT INTO N1, THREE SISTER, TURN LEFT N12 VICTORIA WEST BRITSTOWN, HOPE TOWN, BLOEMHOF, KIMBERLEY, WARRENTON, HOPSTAD, VENTERSDORP, POTCHEFSTROOM, JOHANNESBURG AND RETURN. OP.8248179. (2) NGQWALA LINDIWE CYNTHIA LC ID NO 6003120707086. (3) DISTRICT: WYNBERG. POSTAL ADDRESS: H 478, MATETA STREET, KHAYELITSHA, 7784 C/O CODETA - KHAYELITSHA CODETA KUWAIT RANK; SOLOMON, TSHUKU AVE;

TRUST FUND OFFICE, SITE C; KHAYELITSHA, 7784. (4) ADDITIONAL AUTHORITY, PERMIT NO. 1780571/1 FROM NGQWALA LINDIWE CYNTHIA LC (15 X PASSENGERS, DISTRICT: WYNBERG). (5) 1 X 15 PASSENGERS. (6) THE CONVEYANCE OF TAXI PASSENGERS. (7) AUTHORITY: Permit No. 1780571/1 C94 KHAYELITSHA - MITCHELLS PLAIN ------FROM TAXI RANK IN KHAYELITSHA, LEFT INTO SPINE ROAD, RIGHT INTO SWARTKLIP ROAD, INTO LUZUKO AND DRIFTSAND, INTO SWARTKLIP ROAD, RIGHT INTO IMPERIAL ROAD TO TOWN CENTRE MITCHELLS PLAIN AND RETURN ALONG THE SAME ROUTE. E47 KUWAIT KHAYELITSHA - MITCHELLS PLAIN -----FROM THE TAXI RANK IN KUWAIT KHAYELITSHA, RIGHT INTO SOLOMON TSHUKU DRIVE, RIGHT INTO LASNSDOWNE ROAD, RIGHT INTO MEW WAY, RIGHT INTO SPINE ROAD, RIGHT INTO A Z BERMAN ROAD, LEFT INTO IMPERIAL ROAD, LEFT INTO 1ST AVE, LEFT INTO TAXI RANK AT MITCHELLS PLAIN AND RETURN ALONG THE SAME ROUTE. E48 KUWAIT KHAYELITSHA - MITCHELLS PLAIN FROM THE TAXI RANK IN KUWAIT KHAYELITSHA, RIGHT INTO SOLOMON TSHUKU DRIVE, LEFT INTO LASNSDOWNE ROAD, LEFT INTO SWARTKLIP ROAD, RIGHT INTO HIGHLANDS ROAD, LEFT INTO A Z BERMAN ROAD, RIGHT INTO IMPERIAL ROAD, LEFT INTO 1ST AVE, LEFT INTO TAXI RANK AT MITCHELLS PLAIN AND RETURN ALONG THE SAME ROUTE. E79 KUWAIT - HARARE _____ FROM TAXI RANK IN SITE C KUWAIT, LEFT INTO SOLOMON TSHUKU STREET, LEFT INTO MAPHONGWANA AVE, RIGHT INTO LANSDOWNE ROAD, INTO LUZUKO AND DRIFTSAND, INTO OLD FAURE ROAD, BACK INTO LANSDOWNE ROAD, RIGHT INTO MEW WAY, LEFT INTO PAMA ROAD, RIGHT INTO KUSANA ROAD, RIGHT INTO MAKABENI ROAD, LEFT INTO SPINE ROAD, LEFT INTO NTLAZANE ROAD, RIGHT INTO STEVE BIKO ROAD, LEFT INTO BUKWAYO ROAD, RIGHT INTO NCUMO ROAD, RIGHT INTO FUNZA STREET, INTO KUYASA, INTO WALTER SISULU ROAD, INTO MAKAYA OSCAR MPETHA, INTO TAMBO ROAD, INTO BATANDWA NDONDO ROAD TO HARARE AND RETURN ALONG THE SAME ROUTE. E80 KUWAIT - MAKAZA _____ FROM TAXI RANK IN SITE C KUWAIT, LEFT INTO SOLOMON TSHUKU STREET, LEFT TNTO MAPHONGWANA AVE, RIGHT INTO LANSDOWNE ROAD, INTO LUZUKO AND DRIFTSAND, INTO OLD FAURE ROAD, BACK INTO LANSDOWNE ROAD, RIGHT INTO MEW WAY, LEFT INTO PAMA ROAD, RIGHT INTO KUSANA ROAD, RIGHT INTO MAKABENI ROAD, LEFT INTO SPINE ROAD, INTO LWANDLE DRIVE, INTO ALBERTINA SISULU, INTO MONGEZI ROAD, INTO LAWULO, RIGHT INTO LANSDOWNE ROAD, INTO TUTUAVE, RIGHT INTO LINDELA ROAD TO MAKAZA AND RETURN ALONG THE SAME ROUTE. E81 KUWAIT - MACASSAR ------FROM TAXI RANK IN SITE C KUWAIT, RIGHT INTO SOLOMON TSHUKU STREET, LEFT INTO LANSDOWNE ROAD, RIGHT INTO MEW WAY, LEFT INTO PAMA ROAD, LEFT INTO BONGA DRIVE (M45), INTO SULANI DRIVE, INTO NYATHI AVE, INTO LANSDOWNE ROAD,

RIGHT INTO FUKUTHA ROAD, INTO CEKECHA ROAD TO MACASSAR AND RETURN ALONG THE

SAME ROUTE. ADDITIONAL AUTHORITY _____ L80 KHAYELITSHA - WILLOWVALE _____ FROM TAXI RANK AT THE TREK GARAGE IN LANSDOWNE ROAD KHAYELITSHA, LEFT TNTO MEW WAY, LEFT ONTO R300, ONTO N1 ALONG N1 TO BEAUFORT WEST, INTO DONKIN STREET, RIGHT INTO VOORTREKKER STREET, INTO R61, ALONG R61 TO ABERDEEN, LEFT ONTO R57 TO GRAAFF REINET, THEN ALONG THE R61 TO QUEENSTOWN, COFIMVABA, TSOMO, NGQAMAKHWE, BUTTERWORTH, IDUTYWA STRAIGHT TO WILLOWVALE AND RETURN. 537 KHAYELITSHA - EAST LONDON _____ FROM THE TREK GARAGE IN LANSDOWNE ROAD KHAYELITSHA, LEFT INTO MEW WAY, LEFT ONTO N2, LEFT ONTO R300, ONTO N1, ALONG N1 UNTIL BEAUFORT WEST, RIGHT TNTO R61, ALONG R61 TOWARDS GRAAFF REINETTE, TURN RIGHT TO PORT ELIZABETH, THROUGH JANSENVILLE, SOMERSET EAST, ADELAIDE, FORT BEAUFORT, MADALA, ALICE, KING WILLIAMS TOWN TO EAST LONDON AND RETURN ALONG THE SAME ROUTE. C38 KHAYELITSHA - QUEENSTOWN ------FROM THE TAXI RANK AT THE TREK GARAGE IN LANSDOWNE ROAD KHAYELITSHA, LEFT INTO MEW WAY, LEFT ONTO R300, ONTO N1, ALONG N1 TO BEAUFORT WEST, INTO DONKIN STREET, RIGHT INTO VOORTREKKER STREET, INTO R61, ALONG R61 TO ABERDEEN, LEFT ONTO R57 TO GRAAFF REINET, THEN ALONG THE R61 TO OUEENSTOWN, RIGHT INTO ROBERTSON ROAD, RIGHT INTO CALDERWOOD STREET TO TAXI RANK IN CALDERWOOD STREET QUEENSTOWN AND RETURN ALONG THE SAME ROUTE. F55 KHAYELITSHA - KING WILLIAMSTOWN _____ FROM TAXI RANK AT THE TREK GARAGE IN KHAYELITSHA, INTO LANSDOWNE ROAD, LEFT INTO MEW WAY, RIGHT ONTO N2, ALONG N2 TO KING WILLIAMSTOWN AND RETURN ALONG THE SAME ROUTE. L79 KHAYELITSHA - LADY FRERE FROM TAXI RANK AT THE TREK GARAGE IN LANSDOWNE ROAD KHAYELITSHA, LEFT TNTO MEW WAY, LEFT ONTO R300, ONTO N1 ALONG N1 TO BEAUFORT WEST INTO DONKIN STREET, RIGHT INTO VOORTREKKER STREET, INTO R61, ALONG R61 TO ABERDEEN, LEFT ONTO R57 TO GRAAF REINET, THEN ALONG THE R61 TO QUEENSTOWN, STRAIGHT TO LADY FRERE AND RETURN THE SAME ROUTE. E9 KHAYELITSHA - EAST LONDON FROM TAXI RANK AT THE TREK GARAGE IN KHAYELITSHA, INTO LANSDOWNE ROAD, LEFT INTO MEW WAY, RIGHT ONTO N2, ALONG N2 TO KING WILLIAMSTOWN, ALONG N2 TO THE AMALINDA OFF-RAMP IN EAST LONDON, PROCEED ALONG THE OFF-RAMP TO THE STOP STREET, TURN RIGHT INTO VOORTREKKER ROAD AND PROCEED ALONG VOORTREKKER ROAD WHICH BECOMES AMALINDA MAIN ROAD TO THE FRERE HOSPITAL, TURN RIGHT INTO LENNOX ROAD AND PROCEED TO THE 4 WAY STOP AT THE ORIENTAL PLAZA, PROCEED

ALONG MILNER ROAD TO THE STOP STREET, TURN RIGHT INTO ST. JOHN'S ROAD TO THE ROBOT, THEN TURN LEFT INTO NORTH WEST EXPRESS WAY, PROCEED ALONG NORTH WEST EXPRESS WAY WHICH BECOMES BUFFALO STREET, TURN INTO EAST LONDON TAXI CITY RANK AND RETURN. E98 KHAYELITSHA - UMTATA -------FROM THE TAXI RANK AT THE TREK GARAGE IN LANSDOWNE ROAD KHAYELITSHA, LEFT INTO MEW WAY, LEFT ONTO R300, ONTO N1, ALONG N1 TO BEAUFORT WEST, INTO DONKIN STREET, RIGHT INTO VOORTREKKER STREET, INTO R61, ALONG R61 TO ABERDEEN, LEFT ONTO R57 TO GRAAFF REINET, THEN ALONG THE R61 TO QUEENSTOWN, RIGHT INTO ROBERTSON ROAD, RIGHT INTO CALDERWOOD STREET TO TAXI RANK IN CALDERWOOD STREET QUEENSTOWN, INTO R61 TO TAXI RANK IN UMTATA AND RETURN ALONG THE SAME ROUTE. 060 KHAYELITSHA - MDANTSANE _____ FROM KHAYELITSHA LEFT INTO MEW WAY, LEFT ONTO R300, RIGHT ONTO N1 ALONG Ν1 TO BEAUFORT WEST RIGHT ONTO R61 TO ABERDEEN, RIGHT ONTO R63 TO KEISKAMMAHOEK, PROCEED ALONG R352 TO TANDALA, LEFT ONTO N2 TO KING WILLIAMS TOWN, RIGHT INTO WELLINGTON STREET TO TAXI RANK IN KING WILLIAMS TOWN, MDANTSANE AND RETURN THE SAME ROUTE. 061 KHAYELITSHA - MDANTSANE -------FROM KHAYELITSHA LEFT INTO MEW WAY, RIGHT ONTO N2, PAST SOMERSET WEST, GRABOUW, CALEDON, SWELLENDAM, RIVERSDALE, GEORGE, KNYSNA, HUMANSDORP, PORT ELIZABETH, GRAHAMSTOWN TO FISH RIVER NEAR PEDDIE AND RAY TO KING WILLIAMS TOWN MDANTSANE AND RETURN THE SAME ROUTE. E97 KHAYELITSHA - MDANTSANE FROM TAXI RANK AT THE TREK GARAGE IN KHAYELITSHA, INTO LANSDOWNE ROAD, LEFT INTO MEW WAY, RIGHT ONTO N2, ALONG N2 TO PORT ELIZABETH, INTO R72, ALONG R72 TO TAXI RANK IN MDANTSANE AND RETURN ALONG THE SAME ROUTE SUBJECT TO THE CONDITION THAT ON THE FORWARD JOURNEY NO PASSENGERS ARE PICKED -UP AFTER LEAVING KHAYELITSHA AND ON THE RETURN JOURNEY NO PASSENGERS ARE DROPPED-OFF BEFORE REACHING KHAYELITSHA. M51 KHAYELITSHA - MATATIELE -------FROM TAXI RANK AT THE TREK GARAGE IN LANSDOWNE ROAD KHAYELITSHA, LEFT TNTO MEW-WAY, LEFT ONTO R300, ONTO N1 ALONG N1 TO BEAUFORT WEST, INTO DONKIN STREET, RIGHT INTO VOORTREKKER STREET, INTO R61 TO ABERDEEN, LEFT ONTO R57 TO GRAAF REINET, LEFT ONTO N10 TO MIDDELBURG, LEFT ONTO R58 TO STEYNSBURG, MOLTENO, DORDRECHT, ELLIOT, INDWE, MACLAER, MOUNT FLETCHER STRAIGHT TO MATATIELE AND RETURN THE SAME ROUTE. E20 KHAYELITSHA - TSOLO FROM TAXI RANK AT THE TREK GARAGE KHAYELITSHA, INTO LANSDOWNE ROAD, LEFT INTO MEW WAY, LEFT ONTO N2, ALONG N2, LEFT ONTO R300 TOWARDS N1, ONTO N1, ALONG N1 TO RICHMOND, RIGHT ONTO R398, ALONG R398 TO MIDDELBURG, ONTO R56, ALONG R56 TO INDWE, RIGHT ONTO R396, ALONG R396 TO TAXI RANK AT TSOLO AND RETURN ALONG THE SAME ROUTE. F61 KHAYELITSHA - TELLE BRIDGE FROM TAXI RANK AT TREK GARAGE IN LANSDOWNE ROAD KHAYELITSHA, LEFT INTO MEW WAY, LEFT ONTO N2, ALONG N2 TO R300, ONTO R300 TO N1, ONTO N1 TO COLESBERG, RIGHT ONTO R58 TO LADY GREY, RIGHT ONTO R393 TO STERKSPRUIT ONTO PALMIET ΑТ TELLE BRIDGE AND RETURN ALONG THE SAME ROUTE. KHAYELITSHA - EAST LONDON ------FROM KHAYELITSHA, LEFT ONTO R300, ONTO N1, ALONG N1, TO BEAUFORT WEST, RIGHT INTO R61 TOWARDS GRAAF REINET, PEASTON, THROUGH JANSENVILLE, SOMERSET, BISHO, MDANTSANE, EAST LONDON AND RETURN THE SAME ROUTE. KHAYELITSHA - JOHNANNESBURG _____ FROM KHAYELITSHA INTO MEW WAY, RIGHT INTO N2 LEFT TO R300 ONTO N1 ALONG Ν1 TO LAINGSBURG, BEAUFORT WEST STRAIGHT INTO N1, THREE SISTER, TURN LEFT N12 VICTORIA WEST BRITSTOWN, HOPE TOWN, BLOEMHOF, KIMBERLEY, WARRENTON, HOPSTAD, VENTERSDORP, POTCHEFSTROOM, JOHANNESBURG AND RETURN. OP.8248181. (2) NGQWALA LINDIWE CYNTHIA LC ID NO 6003120707086. (3) DISTRICT: WYNBERG. POSTAL ADDRESS: H 478, MATETA STREET, KHAYELITSHA, 7784 C/O CODETA - KHAYELITSHA CODETA KUWAIT RANK; SOLOMON, TSHUKU AVE; TRUST FUND OFFICE, SITE C; KHAYELITSHA, 7784. (4) ADDITIONAL AUTHORITY, PERMIT NO. 1780570/1 FROM NGQWALA LINDIWE CYNTHIA LC (15 X PASSENGERS, DISTRICT: WYNBERG). (5) 1 X 15 PASSENGERS. (6) THE CONVEYANCE OF TAXI PASSENGERS. (7) AUTHORITY: Permit No. 1780570/1 EXISTING AUTHORITY C94 KHAYELITSHA - MITCHELLS PLAIN ------FROM TAXI RANK IN KHAYELITSHA, LEFT INTO SPINE ROAD, RIGHT INTO SWARTKLIP ROAD, INTO LUZUKO AND DRIFTSAND, INTO SWARTKLIP ROAD, RIGHT INTO IMPERIAL ROAD TO TOWN CENTRE MITCHELLS PLAIN AND RETURN ALONG THE SAME ROUTE. E47 KUWAIT KHAYELITSHA - MITCHELLS PLAIN ----- FROM THE TAXI RANK IN KUWAIT KHAYELITSHA, RIGHT INTO SOLOMON TSHUKU DRIVE, RIGHT INTO LASNSDOWNE ROAD, RIGHT INTO MEW WAY, RIGHT INTO SPINE ROAD, RIGHT INTO A Z BERMAN ROAD, LEFT INTO IMPERIAL ROAD, LEFT INTO 1ST AVE, LEFT INTO TAXI RANK AT MITCHELLS PLAIN AND RETURN ALONG THE SAME ROUTE. E48 KUWAIT KHAYELITSHA - MITCHELLS PLAIN _____ FROM THE TAXI RANK IN KUWAIT KHAYELITSHA, RIGHT INTO SOLOMON TSHUKU DRIVE, LEFT INTO LASNSDOWNE ROAD, LEFT INTO SWARTKLIP ROAD, RIGHT INTO HIGHLANDS ROAD, LEFT INTO A Z BERMAN ROAD, RIGHT INTO IMPERIAL ROAD, LEFT INTO 1ST AVE, LEFT INTO TAXI RANK AT MITCHELLS PLAIN AND RETURN ALONG THE SAME ROUTE. E79 KUWAIT - HARARE _____ FROM TAXI RANK IN SITE C KUWAIT, LEFT INTO SOLOMON TSHUKU STREET, LEFT INTO

MAPHONGWANA AVE, RIGHT INTO LANSDOWNE ROAD, INTO LUZUKO AND DRIFTSAND, INTO OLD FAURE ROAD, BACK INTO LANSDOWNE ROAD, RIGHT INTO MEW WAY, LEFT INTO PAMA ROAD, RIGHT INTO KUSANA ROAD, RIGHT INTO MAKABENI ROAD, LEFT INTO SPINE ROAD, LEFT INTO NTLAZANE ROAD, RIGHT INTO STEVE BIKO ROAD, LEFT TNTO BUKWAYO ROAD, RIGHT INTO NCUMO ROAD, RIGHT INTO FUNZA STREET, INTO KUYASA, INTO WALTER SISULU ROAD, INTO MAKAYA OSCAR MPETHA, INTO TAMBO ROAD, INTO BATANDWA NDONDO ROAD TO HARARE AND RETURN ALONG THE SAME ROUTE. E80 KUWAIT - MAKAZA _____ FROM TAXI RANK IN SITE C KUWAIT, LEFT INTO SOLOMON TSHUKU STREET, LEFT INTO MAPHONGWANA AVE, RIGHT INTO LANSDOWNE ROAD, INTO LUZUKO AND DRIFTSAND, TNTO OLD FAURE ROAD, BACK INTO LANSDOWNE ROAD, RIGHT INTO MEW WAY, LEFT INTO PAMA ROAD, RIGHT INTO KUSANA ROAD, RIGHT INTO MAKABENI ROAD, LEFT INTO SPINE ROAD, INTO LWANDLE DRIVE, INTO ALBERTINA SISULU, INTO MONGEZI ROAD, INTO LAWULO, RIGHT INTO LANSDOWNE ROAD, INTO TUTUAVE, RIGHT INTO LINDELA ROAD TO MAKAZA AND RETURN ALONG THE SAME ROUTE. E81 KUWAIT - MACASSAR _____ FROM TAXI RANK IN SITE C KUWAIT, RIGHT INTO SOLOMON TSHUKU STREET, LEFT INTO LANSDOWNE ROAD, RIGHT INTO MEW WAY, LEFT INTO PAMA ROAD, LEFT INTO BONGA DRIVE (M45), INTO SULANI DRIVE, INTO NYATHI AVE, INTO LANSDOWNE ROAD, RIGHT INTO FUKUTHA ROAD, INTO CEKECHA ROAD TO MACASSAR AND RETURN ALONG THE SAME ROUTE. L80 KHAYELITSHA - WILLOWVALE FROM TAXI RANK AT THE TREK GARAGE IN LANSDOWNE ROAD KHAYELITSHA, LEFT INTO MEW WAY, LEFT ONTO R300, ONTO N1 ALONG N1 TO BEAUFORT WEST, INTO DONKIN STREET, RIGHT INTO VOORTREKKER STREET, INTO R61, ALONG R61 TO ABERDEEN, LEFT ONTO R57 TO GRAAFF REINET, THEN ALONG THE R61 TO QUEENSTOWN, COFIMVABA, TSOMO, NGQAMAKHWE, BUTTERWORTH, IDUTYWA STRAIGHT TO WILLOWVALE AND RETURN. 537 KHAYELITSHA - EAST LONDON _____ FROM THE TREK GARAGE IN LANSDOWNE ROAD KHAYELITSHA, LEFT INTO MEW WAY, LEFT ONTO N2, LEFT ONTO R300, ONTO N1, ALONG N1 UNTIL BEAUFORT WEST, RIGHT INTO R61, ALONG R61 TOWARDS GRAAFF REINETTE, TURN RIGHT TO PORT ELIZABETH, THROUGH JANSENVILLE, SOMERSET EAST, ADELAIDE, FORT BEAUFORT, MADALA, ALICE, KING WILLIAMS TOWN TO EAST LONDON AND RETURN ALONG THE SAME ROUTE. C38 KHAYELITSHA - QUEENSTOWN _____ FROM THE TAXI RANK AT THE TREK GARAGE IN LANSDOWNE ROAD KHAYELITSHA, LEFT INTO MEW WAY, LEFT ONTO R300, ONTO N1, ALONG N1 TO BEAUFORT WEST, INTO DONKIN STREET, RIGHT INTO VOORTREKKER STREET, INTO R61, ALONG R61 TO ABERDEEN, LEFT ONTO R57 TO GRAAFF REINET, THEN ALONG THE R61 TO QUEENSTOWN,

RIGHT INTO ROBERTSON ROAD, RIGHT INTO CALDERWOOD STREET TO TAXI RANK IN

CALDERWOOD STREET QUEENSTOWN AND RETURN ALONG THE SAME ROUTE. F55 KHAYELITSHA - KING WILLIAMSTOWN FROM TAXI RANK AT THE TREK GARAGE IN KHAYELITSHA, INTO LANSDOWNE ROAD, LEFT INTO MEW WAY, RIGHT ONTO N2, ALONG N2 TO KING WILLIAMSTOWN AND RETURN ALONG THE SAME ROUTE. L79 KHAYELITSHA - LADY FRERE _____ FROM TAXI RANK AT THE TREK GARAGE IN LANSDOWNE ROAD KHAYELITSHA, LEFT INTO MEW WAY, LEFT ONTO R300, ONTO N1 ALONG N1 TO BEAUFORT WEST INTO DONKIN STREET, RIGHT INTO VOORTREKKER STREET, INTO R61, ALONG R61 TO ABERDEEN, LEFT ONTO R57 TO GRAAF REINET, THEN ALONG THE R61 TO QUEENSTOWN, STRAIGHT TO LADY FRERE AND RETURN THE SAME ROUTE. E9 KHAYELITSHA - EAST LONDON _____ FROM TAXI RANK AT THE TREK GARAGE IN KHAYELITSHA, INTO LANSDOWNE ROAD, LEFT INTO MEW WAY, RIGHT ONTO N2, ALONG N2 TO KING WILLIAMSTOWN, ALONG N2 TO THE AMALINDA OFF-RAMP IN EAST LONDON, PROCEED ALONG THE OFF-RAMP TO THE STOP STREET, TURN RIGHT INTO VOORTREKKER ROAD AND PROCEED ALONG VOORTREKKER ROAD WHICH BECOMES AMALINDA MAIN ROAD TO THE FRERE HOSPITAL, TURN RIGHT INTO LENNOX ROAD AND PROCEED TO THE 4 WAY STOP AT THE ORIENTAL PLAZA, PROCEED ALONG MILNER ROAD TO THE STOP STREET, TURN RIGHT INTO ST. JOHN'S ROAD TO THE ROBOT, THEN TURN LEFT INTO NORTH WEST EXPRESS WAY, PROCEED ALONG NORTH WEST EXPRESS WAY WHICH BECOMES BUFFALO STREET, TURN INTO EAST LONDON TAXI CITY RANK AND RETURN. E98 KHAYELITSHA - UMTATA _____ FROM THE TAXI RANK AT THE TREK GARAGE IN LANSDOWNE ROAD KHAYELITSHA, LEFT INTO MEW WAY, LEFT ONTO R300, ONTO N1, ALONG N1 TO BEAUFORT WEST, INTO DONKIN STREET, RIGHT INTO VOORTREKKER STREET, INTO R61, ALONG R61 TO ABERDEEN, LEFT ONTO R57 TO GRAAFF REINET, THEN ALONG THE R61 TO QUEENSTOWN, RIGHT INTO ROBERTSON ROAD, RIGHT INTO CALDERWOOD STREET TO TAXI RANK IN CALDERWOOD STREET QUEENSTOWN, INTO R61 TO TAXI RANK IN UMTATA AND RETURN ALONG THE SAME ROUTE. 060 KHAYELITSHA - MDANTSANE _____ FROM KHAYELITSHA LEFT INTO MEW WAY, LEFT ONTO R300, RIGHT ONTO N1 ALONG Ν1 TO BEAUFORT WEST RIGHT ONTO R61 TO ABERDEEN, RIGHT ONTO R63 TO KEISKAMMAHOEK, PROCEED ALONG R352 TO TANDALA, LEFT ONTO N2 TO KING WILLIAMS TOWN, RIGHT INTO WELLINGTON STREET TO TAXI RANK IN KING WILLIAMS TOWN, MDANTSANE AND RETURN THE SAME ROUTE. 061 KHAYELITSHA - MDANTSANE FROM KHAYELITSHA LEFT INTO MEW WAY, RIGHT ONTO N2, PAST SOMERSET WEST, GRABOUW, CALEDON, SWELLENDAM, RIVERSDALE, GEORGE, KNYSNA, HUMANSDORP, PORT ELIZABETH, GRAHAMSTOWN TO FISH RIVER NEAR PEDDIE AND RAY TO KING WILLIAMS TOWN MDANTSANE AND RETURN THE SAME ROUTE.

E97 KHAYELITSHA - MDANTSANE _____ FROM TAXI RANK AT THE TREK GARAGE IN KHAYELITSHA, INTO LANSDOWNE ROAD, LEFT INTO MEW WAY, RIGHT ONTO N2, ALONG N2 TO PORT ELIZABETH, INTO R72, ALONG R72 TO TAXI RANK IN MDANTSANE AND RETURN ALONG THE SAME ROUTE SUBJECT TO THE CONDITION THAT ON THE FORWARD JOURNEY NO PASSENGERS ARE PICKED -UP AFTER LEAVING KHAYELITSHA AND ON THE RETURN JOURNEY NO PASSENGERS ARE DROPPED-OFF BEFORE REACHING KHAYELITSHA. M51 KHAYELITSHA - MATATIELE _____ FROM TAXI RANK AT THE TREK GARAGE IN LANSDOWNE ROAD KHAYELITSHA, LEFT INTO MEW-WAY, LEFT ONTO R300, ONTO N1 ALONG N1 TO BEAUFORT WEST, INTO DONKIN STREET, RIGHT INTO VOORTREKKER STREET, INTO R61 TO ABERDEEN, LEFT ONTO R57 TO GRAAF REINET, LEFT ONTO N10 TO MIDDELBURG, LEFT ONTO R58 TO STEYNSBURG, MOLTENO, DORDRECHT, ELLIOT, INDWE, MACLAER, MOUNT FLETCHER STRAIGHT TO MATATIELE AND RETURN THE SAME ROUTE. E20 KHAYELITSHA - TSOLO _____ FROM TAXI RANK AT THE TREK GARAGE KHAYELITSHA, INTO LANSDOWNE ROAD, LEFT INTO MEW WAY, LEFT ONTO N2, ALONG N2, LEFT ONTO R300 TOWARDS N1, ONTO N1, ALONG N1 TO RICHMOND, RIGHT ONTO R398, ALONG R398 TO MIDDELBURG, ONTO R56, ALONG R56 TO INDWE, RIGHT ONTO R396, ALONG R396 TO TAXI RANK AT TSOLO AND RETURN ALONG THE SAME ROUTE. F61 KHAYELITSHA - TELLE BRIDGE _____ FROM TAXI RANK AT TREK GARAGE IN LANSDOWNE ROAD KHAYELITSHA, LEFT INTO MEW WAY, LEFT ONTO N2, ALONG N2 TO R300, ONTO R300 TO N1, ONTO N1 TO COLESBERG, RIGHT ONTO R58 TO LADY GREY, RIGHT ONTO R393 TO STERKSPRUIT ONTO PALMIET AΤ TELLE BRIDGE AND RETURN ALONG THE SAME ROUTE. KHAYELITSHA - EAST LONDON _____ FROM KHAYELITSHA, LEFT ONTO R300, ONTO N1, ALONG N1, TO BEAUFORT WEST, RIGHT INTO R61 TOWARDS GRAAF REINET, PEASTON, THROUGH JANSENVILLE, SOMERSET, BISHO, MDANTSANE, EAST LONDON AND RETURN THE SAME ROUTE. KHAYELITSHA - JOHNANNESBURG _____. FROM KHAYELITSHA INTO MEW WAY, RIGHT INTO N2 LEFT TO R300 ONTO N1 ALONG Ν1 TO LAINGSBURG, BEAUFORT WEST STRAIGHT INTO N1, THREE SISTER, TURN LEFT N12 VICTORIA WEST BRITSTOWN, HOPE TOWN, BLOEMHOF, KIMBERLEY, WARRENTON, HOPSTAD, VENTERSDORP, POTCHEFSTROOM, JOHANNESBURG AND RETURN. OP.8248183. (2) NGQWALA LINDIWE CYNTHIA LC ID NO 6003120707086. (3) DISTRICT: WYNBERG. POSTAL ADDRESS: H 478, MATETA STREET, KHAYELITSHA, 7784 C/O CODETA - KHAYELITSHA CODETA KUWAIT RANK; SOLOMON, TSHUKU AVE; TRUST FUND OFFICE, SITE C; KHAYELITSHA, 7784. (4) ADDITIONAL AUTHORITY, PERMIT NO. 1712943/1 FROM NGQWALA LINDIWE CYNTHIA LC (15 X PASSENGERS,

DISTRICT: WYNBERG). (5) 1 X 15 PASSENGERS. (6) THE CONVEYANCE OF TAXI

PASSENGERS. (7) AUTHORITY:

Permit No. 1712943/1 E47 KUWAIT KHAYELITSHA - MITCHELL'S PLAIN -----FROM THE TAXI RANK IN KUWAIT KHAYELITSHA, RIGHT INTO SOLOMON TSHUKU DRIVE, RIGHT INTO LASNSDOWNE ROAD, RIGHT INTO MEW WAY, RIGHT INTO SPINE ROAD, RIGHT INTO A Z BERMAN ROAD, LEFT INTO IMPERIAL ROAD, LEFT INTO 1ST AVE, LEFT INTO TAXI RANK AT MITCHELLS PLAIN AND RETURN ALONG THE SAME ROUTE. E48 KUWAIT KHAYELITSHA - MITCHELL'S PLAIN -----FROM THE TAXI RANK IN KUWAIT KHAYELITSHA, RIGHT INTO SOLOMON TSHUKU DRIVE, LEFT INTO LASNSDOWNE ROAD, LEFT INTO SWARTKLIP ROAD, RIGHT INTO HIGHLANDS ROAD, LEFT INTO A Z BERMAN ROAD, RIGHT INTO IMPERIAL ROAD, LEFT INTO 1ST AVE, LEFT INTO TAXI RANK AT MITCHELLS PLAIN AND RETURN ALONG THE SAME ROUTE. E49 SITE B KHAYELISHA - MITCHELL'S PLAIN _____ FROM TAXI RANK AT SANLAM CENTRE SITE B KHAYELITSHA, LEFT INTO SULANI DRIVE, RIGHT INTO BONGA DRIVE, LEFT INTO PAMA ROAD, LEFT INTO MONGEZI TREET, LEFT INTO BONGA DRIVE, RIGHT INTO SPINE ROAD, RIGHT INTO SWARTKLIP ROAD, LEFT INTO IMPERIAL ROAD, LEFT INTO 1ST AVE, RIGHT INTO 4TH AVE, LEFT INTO TAXI RANK AT MITCHELLS PLAIN AND RETURN ALONG THE SAME ROUTE. E50 MACASSAR KHAYELITSHA - MITCHELL'S PLAIN -----FROM TAXI RANK AT NUWAYS MACASSAR KHAYELITSHA, RIGHT INTO FUKUTHA STRAAT, RIGHT INTO WALTER SISULU ROAD, LEFT INTO STEVE BIKO ROAD, RIGHT INTO SWARTKLIP ROAD, LEFT INTO KATDORING STREET, INTO 1ST AVE, LEFT INTO 4TH AVE, LEFT INTO TAXI RANK AT MITCHELLS PLAIN AND RETURN ALONG THE SAME ROUTE. C94 KHAYELITSHA -MITCHELLS PLAIN _____ FROM TAXI RANK IN KHAYELITSHA, LEFT INTO SPINE ROAD, RIGHT INTO SWARTKLIP ROAD, INTO LUZUKO AND DRIFTSAND, INTO SWARTKLIP ROAD, RIGHT INTO IMPERIAL ROAD TO TOWN CENTRE MITCHELLS PLAIN AND RETURN ALONG THE SAME ROUTE. ADDITIONAL AUTHORITY _____ L80 KHAYELITSHA - WILLOWVALE _____ FROM TAXI RANK AT THE TREK GARAGE IN LANSDOWNE ROAD KHAYELITSHA, LEFT TNTO MEW WAY, LEFT ONTO R300, ONTO N1 ALONG N1 TO BEAUFORT WEST, INTO DONKIN STREET, RIGHT INTO VOORTREKKER STREET, INTO R61, ALONG R61 TO ABERDEEN, LEFT ONTO R57 TO GRAAFF REINET, THEN ALONG THE R61 TO QUEENSTOWN, COFIMVABA, TSOMO, NGQAMAKHWE, BUTTERWORTH, IDUTYWA STRAIGHT TO WILLOWVALE AND RETURN. 537 KHAYELITSHA - EAST LONDON -------FROM THE TREK GARAGE IN LANSDOWNE ROAD KHAYELITSHA, LEFT INTO MEW WAY, LEFT ONTO N2, LEFT ONTO R300, ONTO N1, ALONG N1 UNTIL BEAUFORT WEST, RIGHT INTO R61, ALONG R61 TOWARDS GRAAFF REINETTE, TURN RIGHT TO PORT ELIZABETH, THROUGH JANSENVILLE, SOMERSET EAST, ADELAIDE, FORT BEAUFORT, MADALA, ALICE,

KING WILLIAMS TOWN TO EAST LONDON AND RETURN ALONG THE SAME ROUTE. C38 KHAYELITSHA - QUEENSTOWN _____ FROM THE TAXI RANK AT THE TREK GARAGE IN LANSDOWNE ROAD KHAYELITSHA, LEFT INTO MEW WAY, LEFT ONTO R300, ONTO N1, ALONG N1 TO BEAUFORT WEST, INTO DONKIN STREET, RIGHT INTO VOORTREKKER STREET, INTO R61, ALONG R61 TO ABERDEEN, LEFT ONTO R57 TO GRAAFF REINET, THEN ALONG THE R61 TO QUEENSTOWN, RIGHT INTO ROBERTSON ROAD, RIGHT INTO CALDERWOOD STREET TO TAXI RANK IN CALDERWOOD STREET QUEENSTOWN AND RETURN ALONG THE SAME ROUTE. F55 KHAYELITSHA - KING WILLIAMSTOWN _____ FROM TAXI RANK AT THE TREK GARAGE IN KHAYELITSHA, INTO LANSDOWNE ROAD, LEFT INTO MEW WAY, RIGHT ONTO N2, ALONG N2 TO KING WILLIAMSTOWN AND RETURN ALONG THE SAME ROUTE. L79 KHAYELITSHA - LADY FRERE FROM TAXI RANK AT THE TREK GARAGE IN LANSDOWNE ROAD KHAYELITSHA, LEFT INTO MEW WAY, LEFT ONTO R300, ONTO N1 ALONG N1 TO BEAUFORT WEST INTO DONKIN STREET, RIGHT INTO VOORTREKKER STREET, INTO R61, ALONG R61 TO ABERDEEN, LEFT ONTO R57 TO GRAAF REINET, THEN ALONG THE R61 TO QUEENSTOWN, STRAIGHT TO LADY FRERE AND RETURN THE SAME ROUTE. E9 KHAYELITSHA - EAST LONDON _____ FROM TAXI RANK AT THE TREK GARAGE IN KHAYELITSHA, INTO LANSDOWNE ROAD, LEFT INTO MEW WAY, RIGHT ONTO N2, ALONG N2 TO KING WILLIAMSTOWN, ALONG N2 TO THE AMALINDA OFF-RAMP IN EAST LONDON, PROCEED ALONG THE OFF-RAMP TO THE STOP STREET, TURN RIGHT INTO VOORTREKKER ROAD AND PROCEED ALONG VOORTREKKER ROAD WHICH BECOMES AMALINDA MAIN ROAD TO THE FRERE HOSPITAL, TURN RIGHT INTO LENNOX ROAD AND PROCEED TO THE 4 WAY STOP AT THE ORIENTAL PLAZA, PROCEED ALONG MILNER ROAD TO THE STOP STREET, TURN RIGHT INTO ST. JOHN'S ROAD TO THE ROBOT, THEN TURN LEFT INTO NORTH WEST EXPRESS WAY, PROCEED ALONG NORTH WEST EXPRESS WAY WHICH BECOMES BUFFALO STREET, TURN INTO EAST LONDON TAXI CITY RANK AND RETURN. E98 KHAYELITSHA - UMTATA _____ FROM THE TAXI RANK AT THE TREK GARAGE IN LANSDOWNE ROAD KHAYELITSHA, LEFT INTO MEW WAY, LEFT ONTO R300, ONTO N1, ALONG N1 TO BEAUFORT WEST, INTO DONKIN STREET, RIGHT INTO VOORTREKKER STREET, INTO R61, ALONG R61 TO ABERDEEN, LEFT ONTO R57 TO GRAAFF REINET, THEN ALONG THE R61 TO QUEENSTOWN, RIGHT INTO ROBERTSON ROAD, RIGHT INTO CALDERWOOD STREET TO TAXI RANK IN CALDERWOOD STREET QUEENSTOWN, INTO R61 TO TAXI RANK IN UMTATA AND RETURN ALONG THE SAME ROUTE. 060 KHAYELITSHA - MDANTSANE ------FROM KHAYELITSHA LEFT INTO MEW WAY, LEFT ONTO R300, RIGHT ONTO N1 ALONG Ν1 TO BEAUFORT WEST RIGHT ONTO R61 TO ABERDEEN, RIGHT ONTO R63 TO KEISKAMMAHOEK, PROCEED ALONG R352 TO TANDALA, LEFT ONTO N2 TO KING

WILLIAMS

TOWN, RIGHT INTO WELLINGTON STREET TO TAXI RANK IN KING WILLIAMS TOWN, MDANTSANE AND RETURN THE SAME ROUTE. 061 KHAYELITSHA - MDANTSANE _____ FROM KHAYELITSHA LEFT INTO MEW WAY, RIGHT ONTO N2, PAST SOMERSET WEST, GRABOUW, CALEDON, SWELLENDAM, RIVERSDALE, GEORGE, KNYSNA, HUMANSDORP, PORT ELIZABETH, GRAHAMSTOWN TO FISH RIVER NEAR PEDDIE AND RAY TO KING WILLIAMS TOWN MDANTSANE AND RETURN THE SAME ROUTE. E97 KHAYELITSHA - MDANTSANE FROM TAXI RANK AT THE TREK GARAGE IN KHAYELITSHA, INTO LANSDOWNE ROAD, LEFT INTO MEW WAY, RIGHT ONTO N2, ALONG N2 TO PORT ELIZABETH, INTO R72, ALONG R72 TO TAXI RANK IN MDANTSANE AND RETURN ALONG THE SAME ROUTE SUBJECT TO THE CONDITION THAT ON THE FORWARD JOURNEY NO PASSENGERS ARE PICKED -UP AFTER LEAVING KHAYELITSHA AND ON THE RETURN JOURNEY NO PASSENGERS ARE DROPPED-OFF BEFORE REACHING KHAYELITSHA. M51 KHAYELITSHA - MATATIELE ------FROM TAXI RANK AT THE TREK GARAGE IN LANSDOWNE ROAD KHAYELITSHA, LEFT INTO MEW-WAY, LEFT ONTO R300, ONTO N1 ALONG N1 TO BEAUFORT WEST, INTO DONKIN STREET, RIGHT INTO VOORTREKKER STREET, INTO R61 TO ABERDEEN, LEFT ONTO R57 TO GRAAF REINET, LEFT ONTO N10 TO MIDDELBURG, LEFT ONTO R58 TO STEYNSBURG, MOLTENO, DORDRECHT, ELLIOT, INDWE, MACLAER, MOUNT FLETCHER STRAIGHT TO MATATIELE AND RETURN THE SAME ROUTE. E20 KHAYELITSHA - TSOLO ------FROM TAXI RANK AT THE TREK GARAGE KHAYELITSHA, INTO LANSDOWNE ROAD, LEFT INTO MEW WAY, LEFT ONTO N2, ALONG N2, LEFT ONTO R300 TOWARDS N1, ONTO N1, ALONG N1 TO RICHMOND, RIGHT ONTO R398, ALONG R398 TO MIDDELBURG, ONTO R56, ALONG R56 TO INDWE, RIGHT ONTO R396, ALONG R396 TO TAXI RANK AT TSOLO AND RETURN ALONG THE SAME ROUTE. F61 KHAYELITSHA - TELLE BRIDGE _____ FROM TAXI RANK AT TREK GARAGE IN LANSDOWNE ROAD KHAYELITSHA, LEFT INTO MEW WAY, LEFT ONTO N2, ALONG N2 TO R300, ONTO R300 TO N1, ONTO N1 TO COLESBERG. RIGHT ONTO R58 TO LADY GREY, RIGHT ONTO R393 TO STERKSPRUIT ONTO PALMIET AΤ TELLE BRIDGE AND RETURN ALONG THE SAME ROUTE. KHAYELITSHA - EAST LONDON ------FROM KHAYELITSHA, LEFT ONTO R300, ONTO N1, ALONG N1, TO BEAUFORT WEST, RIGHT INTO R61 TOWARDS GRAAF REINET, PEASTON, THROUGH JANSENVILLE, SOMERSET, BISHO, MDANTSANE, EAST LONDON AND RETURN THE SAME ROUTE. KHAYELITSHA - JOHNANNESBURG _____ FROM KHAYELITSHA INTO MEW WAY, RIGHT INTO N2 LEFT TO R300 ONTO N1 ALONG Ν1 TO LAINGSBURG, BEAUFORT WEST STRAIGHT INTO N1, THREE SISTER, TURN LEFT N12 VICTORIA WEST BRITSTOWN, HOPE TOWN, BLOEMHOF, KIMBERLEY, WARRENTON,

HOPSTAD, VENTERSDORP, POTCHEFSTROOM, JOHANNESBURG AND RETURN.

OP.8248185. (2) DESEWULI JAPAN PATRICK JP ID NO 6008185615082. (3) DISTRICT: WYNBERG. POSTAL ADDRESS: P650, SITE B, KHAYELITSHA, 7784 C/O CODETA - KHAYELITSHA CODETA KUWAIT RANK; SOLOMON, TSHUKU AVE; TRUST FUND OFFICE, SITE C; KHAYELITSHA, 7784. (4) ADDITIONAL AUTHORITY, PERMIT NO. 1787265/1 FROM DESEWULI JAPAN PATRICK JP (13 X PASSENGERS, DISTRICT: WYNBERG). (5) 1 X 13 PASSENGERS. (6) THE CONVEYANCE OF TAXI PASSENGERS. (7) AUTHORITY: Permit No. 1787265/1 C94 KHAYELITSHA - MITCHELLS PLAIN ------FROM TAXI RANK IN KHAYELITSHA, LEFT INTO SPINE ROAD, RIGHT INTO SWARTKLIP ROAD, INTO LUZUKO AND DRIFTSAND, INTO SWARTKLIP ROAD, RIGHT INTO IMPERIAL ROAD TO TOWN CENTRE MITCHELLS PLAIN AND RETURN ALONG THE SAME ROUTE. E47 KUWAIT KHAYELITSHA - MITCHELLS PLAIN _____ FROM THE TAXI RANK IN KUWAIT KHAYELITSHA, RIGHT INTO SOLOMON TSHUKU DRIVE. RIGHT INTO LASNSDOWNE ROAD, RIGHT INTO MEW WAY, RIGHT INTO SPINE ROAD, RIGHT INTO A Z BERMAN ROAD, LEFT INTO IMPERIAL ROAD, LEFT INTO 1ST AVE, LEFT INTO TAXI RANK AT MITCHELLS PLAIN AND RETURN ALONG THE SAME ROUTE. E48 KUWAIT KHAYELITSHA - MITCHELLS PLAIN _____ FROM THE TAXI RANK IN KUWAIT KHAYELITSHA, RIGHT INTO SOLOMON TSHUKU DRIVE, LEFT INTO LASNSDOWNE ROAD, LEFT INTO SWARTKLIP ROAD, RIGHT INTO HIGHLANDS ROAD, LEFT INTO A Z BERMAN ROAD, RIGHT INTO IMPERIAL ROAD, LEFT INTO 1ST AVE, LEFT INTO TAXI RANK AT MITCHELLS PLAIN AND RETURN ALONG THE SAME ROUTE. E49 SITE B KHAYELITSHA - MITCHELLS PLAIN _____ FROM TAXI RANK AT SANLAM CENTRE SITE B KHAYELITSHA, LEFT INTO SULANI DRIVE, RIGHT INTO BONGA DRIVE, LEFT INTO PAMA ROAD, LEFT INTO MONGEZI TREET, LEFT INTO BONGA DRIVE, RIGHT INTO SPINE ROAD, RIGHT INTO SWARTKLIP ROAD, LEFT INTO IMPERIAL ROAD, LEFT INTO 1ST AVE, RIGHT INTO 4TH AVE, LEFT INTO TAXI RANK AT MITCHELLS PLAIN AND RETURN ALONG THE SAME ROUTE. E50 MACASSAR KHAYELITSHA - MITCHELLS PLAIN _____ FROM TAXI RANK AT NUWAYS MACASSAR KHAYELITSHA, RIGHT INTO FUKUTHA STRAAT, RIGHT INTO WALTER SISULU ROAD, LEFT INTO STEVE BIKO ROAD, RIGHT INTO SWARTKLIP ROAD, LEFT INTO KATDORING STREET, INTO 1ST AVE, LEFT INTO 4TH AVE, LEFT INTO TAXI RANK AT MITCHELLS PLAIN AND RETURN ALONG THE SAME ROUTE. E51 TOWN TWO KHAYELITSHA - MITCHELLS PLAIN FROM TAXI RANK IN TOWN TWO KHAYELITSHA, RIGHT INTO LANSDOWNE ROAD, LEFT INTO SPINE ROAD, RIGHT INTO 1ST AVE, LEFT INTO NABOOM ROAD MITCHELLS PLAIN AND RETURN ALONG THE SAME ROUTE. E52 LUZUKO RANK KHAYELITSHA - MITCHELLS PLAIN _____ FROM THE LUZUKO TAXI RANK KHAYELITSHA, RIGHT INTO SWARTKLIP ROAD, LEFT INTO SHERFIELD ROAD, INTO A Z BERMAN ROAD, RIGHT INTO 8TH AVE, LEFT INTO 1ST AVE, RIGHT INTO NABOOM ROAD MITCHELLS PLAIN AND RETURN ALONG THE SAME

ROUTE. E53 HARARE KHAYELITSHA - MITCHELLS PLAIN _____ FROM TAXI RANK AT HARARE KHAYELITSHA, LEFT INTO NCUMO ROAD, LEFT INTO NTLAZANE ROAD, LEFT INTO NCUMO ROAD, RIGHT INTO BUKWAYO STREET, LEFT INTO STEVE BIKO ROAD, RIGHT INTO MEW WAY, LEFT INTO SPINE ROAD, RIGHT INTO 1ST AVE, LEFT INTO NABOOM ROAD MITCHELLS PLAIN AND RETURN ALONG THE SAME ROUTE. E54 MAKAYA KHAYELITSHA - MITCHELLS PLAIN _____ FROM TAXI RANK AT MAKAYA KHAYELITSHA, RIGHT INTO OSCAR MPETA ROAD, RIGHT INTO JOE GQABI STREET, RIGHT INTO GOVAN MBEKI STREET, LEFT INTO OSCAR MPETA ROAD, RIGHT INTO THAMBO ROAD, LEFT INTO BATANDWA NDONDO ROAD, RIGHT INTO WALTER SISULU ROAD, LEFT INTO SPINE ROAD, RIGHT INTO 1ST AVE, LEFT INTO NABOOM ROAD MITCHELLS PLAIN AND RETURN ALONG THE SAME ROUTE. ADDITIONAL AUTHORITY _____ L80 KHAYELITSHA - WILLOWVALE _____ FROM TAXI RANK AT THE TREK GARAGE IN LANSDOWNE ROAD KHAYELITSHA, LEFT INTO MEW WAY, LEFT ONTO R300, ONTO N1 ALONG N1 TO BEAUFORT WEST, INTO DONKIN STREET, RIGHT INTO VOORTREKKER STREET, INTO R61, ALONG R61 TO ABERDEEN, LEFT ONTO R57 TO GRAAFF REINET, THEN ALONG THE R61 TO QUEENSTOWN, COFIMVABA, TSOMO, NGQAMAKHWE, BUTTERWORTH, IDUTYWA STRAIGHT TO WILLOWVALE AND RETURN. 537 KHAYELITSHA - EAST LONDON _____ FROM THE TREK GARAGE IN LANSDOWNE ROAD KHAYELITSHA, LEFT INTO MEW WAY, LEFT ONTO N2, LEFT ONTO R300, ONTO N1, ALONG N1 UNTIL BEAUFORT WEST, RIGHT INTO R61, ALONG R61 TOWARDS GRAAFF REINETTE, TURN RIGHT TO PORT ELIZABETH, THROUGH JANSENVILLE, SOMERSET EAST, ADELAIDE, FORT BEAUFORT, MADALA, ALICE, KING WILLIAMS TOWN TO EAST LONDON AND RETURN ALONG THE SAME ROUTE. C38 KHAYELITSHA - QUEENSTOWN _____ FROM THE TAXI RANK AT THE TREK GARAGE IN LANSDOWNE ROAD KHAYELITSHA, LEFT INTO MEW WAY, LEFT ONTO R300, ONTO N1, ALONG N1 TO BEAUFORT WEST, INTO DONKIN STREET, RIGHT INTO VOORTREKKER STREET, INTO R61, ALONG R61 TO ABERDEEN, LEFT ONTO R57 TO GRAAFF REINET, THEN ALONG THE R61 TO QUEENSTOWN, RIGHT INTO ROBERTSON ROAD, RIGHT INTO CALDERWOOD STREET TO TAXI RANK IN CALDERWOOD STREET QUEENSTOWN AND RETURN ALONG THE SAME ROUTE. F55 KHAYELITSHA - KING WILLIAMSTOWN _____ FROM TAXI RANK AT THE TREK GARAGE IN KHAYELITSHA, INTO LANSDOWNE ROAD, LEFT INTO MEW WAY, RIGHT ONTO N2, ALONG N2 TO KING WILLIAMSTOWN AND RETURN ALONG THE SAME ROUTE. L79 KHAYELITSHA - LADY FRERE _____ FROM TAXI RANK AT THE TREK GARAGE IN LANSDOWNE ROAD KHAYELITSHA, LEFT INTO

MEW WAY, LEFT ONTO R300, ONTO N1 ALONG N1 TO BEAUFORT WEST INTO DONKIN STREET, RIGHT INTO VOORTREKKER STREET, INTO R61, ALONG R61 TO ABERDEEN, LEFT ONTO R57 TO GRAAF REINET, THEN ALONG THE R61 TO QUEENSTOWN, STRAIGHT TO LADY FRERE AND RETURN THE SAME ROUTE. E9 KHAYELITSHA - EAST LONDON _____ FROM TAXI RANK AT THE TREK GARAGE IN KHAYELITSHA, INTO LANSDOWNE ROAD, LEFT INTO MEW WAY, RIGHT ONTO N2, ALONG N2 TO KING WILLIAMSTOWN, ALONG N2 TO THE AMALINDA OFF-RAMP IN EAST LONDON, PROCEED ALONG THE OFF-RAMP TO THE STOP STREET, TURN RIGHT INTO VOORTREKKER ROAD AND PROCEED ALONG VOORTREKKER ROAD WHICH BECOMES AMALINDA MAIN ROAD TO THE FRERE HOSPITAL, TURN RIGHT INTO LENNOX ROAD AND PROCEED TO THE 4 WAY STOP AT THE ORIENTAL PLAZA, PROCEED ALONG MILNER ROAD TO THE STOP STREET, TURN RIGHT INTO ST. JOHN'S ROAD TO THE ROBOT, THEN TURN LEFT INTO NORTH WEST EXPRESS WAY, PROCEED ALONG NORTH WEST EXPRESS WAY WHICH BECOMES BUFFALO STREET, TURN INTO EAST LONDON TAXI CITY RANK AND RETURN. E98 KHAYELITSHA - UMTATA _____ FROM THE TAXI RANK AT THE TREK GARAGE IN LANSDOWNE ROAD KHAYELITSHA, LEFT INTO MEW WAY, LEFT ONTO R300, ONTO N1, ALONG N1 TO BEAUFORT WEST, INTO DONKIN STREET, RIGHT INTO VOORTREKKER STREET, INTO R61, ALONG R61 TO ABERDEEN, LEFT ONTO R57 TO GRAAFF REINET, THEN ALONG THE R61 TO OUEENSTOWN, RIGHT INTO ROBERTSON ROAD, RIGHT INTO CALDERWOOD STREET TO TAXI RANK IN CALDERWOOD STREET QUEENSTOWN, INTO R61 TO TAXI RANK IN UMTATA AND RETURN ALONG THE SAME ROUTE. 060 KHAYELITSHA - MDANTSANE _____ FROM KHAYELITSHA LEFT INTO MEW WAY, LEFT ONTO R300, RIGHT ONTO N1 ALONG Ν1 TO BEAUFORT WEST RIGHT ONTO R61 TO ABERDEEN, RIGHT ONTO R63 TO KEISKAMMAHOEK, PROCEED ALONG R352 TO TANDALA, LEFT ONTO N2 TO KING WILLIAMS TOWN, RIGHT INTO WELLINGTON STREET TO TAXI RANK IN KING WILLIAMS TOWN, MDANTSANE AND RETURN THE SAME ROUTE. 061 KHAYELITSHA - MDANTSANE _____ FROM KHAYELITSHA LEFT INTO MEW WAY, RIGHT ONTO N2, PAST SOMERSET WEST, GRABOUW, CALEDON, SWELLENDAM, RIVERSDALE, GEORGE, KNYSNA, HUMANSDORP, PORT ELIZABETH, GRAHAMSTOWN TO FISH RIVER NEAR PEDDIE AND RAY TO KING WILLIAMS TOWN MDANTSANE AND RETURN THE SAME ROUTE. E97 KHAYELITSHA - MDANTSANE _____ FROM TAXI RANK AT THE TREK GARAGE IN KHAYELITSHA, INTO LANSDOWNE ROAD, LEFT INTO MEW WAY, RIGHT ONTO N2, ALONG N2 TO PORT ELIZABETH, INTO R72, ALONG R72 TO TAXI RANK IN MDANTSANE AND RETURN ALONG THE SAME ROUTE SUBJECT TO THE CONDITION THAT ON THE FORWARD JOURNEY NO PASSENGERS ARE PICKED -UP AFTER LEAVING KHAYELITSHA AND ON THE RETURN JOURNEY NO PASSENGERS ARE DROPPED-OFF BEFORE REACHING KHAYELITSHA. M51 KHAYELITSHA - MATATIELE _____

FROM TAXI RANK AT THE TREK GARAGE IN LANSDOWNE ROAD KHAYELITSHA, LEFT TNTO MEW-WAY, LEFT ONTO R300, ONTO N1 ALONG N1 TO BEAUFORT WEST, INTO DONKIN STREET, RIGHT INTO VOORTREKKER STREET, INTO R61 TO ABERDEEN, LEFT ONTO R57 TO GRAAF REINET, LEFT ONTO N10 TO MIDDELBURG, LEFT ONTO R58 TO STEYNSBURG, MOLTENO, DORDRECHT, ELLIOT, INDWE, MACLAER, MOUNT FLETCHER STRAIGHT TO MATATIELE AND RETURN THE SAME ROUTE. E20 KHAYELITSHA - TSOLO _____ FROM TAXI RANK AT THE TREK GARAGE KHAYELITSHA, INTO LANSDOWNE ROAD, LEFT INTO MEW WAY, LEFT ONTO N2, ALONG N2, LEFT ONTO R300 TOWARDS N1, ONTO N1, ALONG N1 TO RICHMOND, RIGHT ONTO R398, ALONG R398 TO MIDDELBURG, ONTO R56, ALONG R56 TO INDWE, RIGHT ONTO R396, ALONG R396 TO TAXI RANK AT TSOLO AND RETURN ALONG THE SAME ROUTE. F61 KHAYELITSHA - TELLE BRIDGE _____ FROM TAXI RANK AT TREK GARAGE IN LANSDOWNE ROAD KHAYELITSHA, LEFT INTO MEW WAY, LEFT ONTO N2, ALONG N2 TO R300, ONTO R300 TO N1, ONTO N1 TO COLESBERG, RIGHT ONTO R58 TO LADY GREY, RIGHT ONTO R393 TO STERKSPRUIT ONTO PALMIET AT TELLE BRIDGE AND RETURN ALONG THE SAME ROUTE. KHAYELITSHA - EAST LONDON _____ FROM KHAYELITSHA, LEFT ONTO R300, ONTO N1, ALONG N1, TO BEAUFORT WEST, RIGHT INTO R61 TOWARDS GRAAF REINET, PEASTON, THROUGH JANSENVILLE, SOMERSET, BISHO, MDANTSANE, EAST LONDON AND RETURN THE SAME ROUTE. KHAYELITSHA - JOHNANNESBURG FROM KHAYELITSHA INTO MEW WAY, RIGHT INTO N2 LEFT TO R300 ONTO N1 ALONG Ν1 TO LAINGSBURG, BEAUFORT WEST STRAIGHT INTO N1, THREE SISTER, TURN LEFT N12 VICTORIA WEST BRITSTOWN, HOPE TOWN, BLOEMHOF, KIMBERLEY, WARRENTON, HOPSTAD, VENTERSDORP, POTCHEFSTROOM, JOHANNESBURG AND RETURN. OP.8248187. (2) NONDALA NOKUTHULA VICTORIA NV ID NO 7402160766086. (3) DISTRICT: WYNBERG. POSTAL ADDRESS: 2937 VILLAGE 4, BROWNS FARM, PHILLIPI, 7785 C/O CODETA - KHAYELITSHA CODETA KUWAIT RANK; SOLOMON, TSHUKU AVE; TRUST FUND OFFICE, SITE C; KHAYELITSHA, 7784. (4) ADDITIONAL AUTHORITY, PERMIT NO. 1781961/0 FROM NONDALA NOKUTHULA VICTORIA NV (15 X PASSENGERS, DISTRICT: WYNBERG). (5) 1 X 15 PASSENGERS. (6) THE CONVEYANCE OF TAXI PASSENGERS. (7) AUTHORITY: Permit No. 1781961/0 E47 KUWAIT KHAYELITSHA - MITCHELLS PLAIN _____ FROM THE TAXI RANK IN KUWAIT KHAYELITSHA, RIGHT INTO SOLOMON TSHUKU DRIVE. RIGHT INTO LASNSDOWNE ROAD, RIGHT INTO MEW WAY, RIGHT INTO SPINE ROAD, RIGHT INTO A Z BERMAN ROAD, LEFT INTO IMPERIAL ROAD, LEFT INTO 1ST AVE, LEFT INTO TAXI RANK AT MITCHELLS PLAIN AND RETURN ALONG THE SAME ROUTE. E48 KUWAIT KHAYELITSHA - MITCHELLS PLAIN

FROM THE TAXI RANK IN KUWAIT KHAYELITSHA, RIGHT INTO SOLOMON TSHUKU DRIVE, LEFT INTO LASNSDOWNE ROAD, LEFT INTO SWARTKLIP ROAD, RIGHT INTO HIGHLANDS ROAD, LEFT INTO A Z BERMAN ROAD, RIGHT INTO IMPERIAL ROAD, LEFT INTO 1ST AVE, LEFT INTO TAXI RANK AT MITCHELLS PLAIN AND RETURN ALONG THE SAME ROUTE. E49 SITE B KHAYELITSHA - MITCHELLS PLAIN _____ FROM TAXI RANK AT SANLAM CENTRE SITE B KHAYELITSHA, LEFT INTO SULANI DRIVE. RIGHT INTO BONGA DRIVE, LEFT INTO PAMA ROAD, LEFT INTO MONGEZI TREET, LEFT INTO BONGA DRIVE, RIGHT INTO SPINE ROAD, RIGHT INTO SWARTKLIP ROAD, LEFT INTO IMPERIAL ROAD, LEFT INTO 1ST AVE, RIGHT INTO 4TH AVE, LEFT INTO TAXI RANK AT MITCHELLS PLAIN AND RETURN ALONG THE SAME ROUTE. E50 MACASSAR KHAYELITSHA - MITCHELLS PLAIN _____ FROM TAXI RANK AT NUWAYS MACASSAR KHAYELITSHA, RIGHT INTO FUKUTHA STRAAT, RIGHT INTO WALTER SISULU ROAD, LEFT INTO STEVE BIKO ROAD, RIGHT INTO SWARTKLIP ROAD, LEFT INTO KATDORING STREET, INTO 1ST AVE, LEFT INTO 4TH AVE, LEFT INTO TAXI RANK AT MITCHELLS PLAIN AND RETURN ALONG THE SAME ROUTE. E51 TOWN TWO KHAYELITSHA - MITCHELLS PLAIN _____ FROM TAXI RANK IN TOWN TWO KHAYELITSHA, RIGHT INTO LANSDOWNE ROAD, LEFT INTO SPINE ROAD, RIGHT INTO 1ST AVE, LEFT INTO NABOOM ROAD MITCHELLS PLAIN AND RETURN ALONG THE SAME ROUTE E52 LUZUKO RANK KHAYELITSHA - MITCHELLS PLAIN _____ FROM THE LUZUKO TAXI RANK KHAYELITSHA, RIGHT INTO SWARTKLIP ROAD, LEFT TNTO SHERFIELD ROAD, INTO A Z BERMAN ROAD, RIGHT INTO 8TH AVE, LEFT INTO 1ST AVE, RIGHT INTO NABOOM ROAD MITCHELLS PLAIN AND RETURN ALONG THE SAME ROUTE. E53 HARARE KHAYELITSHA - MITCHELLS PLAIN _____ FROM TAXI RANK AT HARARE KHAYELITSHA, LEFT INTO NCUMO ROAD, LEFT INTO NTLAZANE ROAD, LEFT INTO NCUMO ROAD, RIGHT INTO BUKWAYO STREET, LEFT INTO STEVE BIKO ROAD, RIGHT INTO MEW WAY, LEFT INTO SPINE ROAD, RIGHT INTO 1ST AVE, LEFT INTO NABOOM ROAD MITCHELLS PLAIN AND RETURN ALONG THE SAME ROUTE. E54 MAKAYA KHAYELITSHA - MITCHELLS PLAIN FROM TAXI RANK AT MAKAYA KHAYELITSHA, RIGHT INTO OSCAR MPETA ROAD, RIGHT INTO JOE GQABI STREET, RIGHT INTO GOVAN MBEKI STREET, LEFT INTO OSCAR MPETA ROAD, RIGHT INTO THAMBO ROAD, LEFT INTO BATANDWA NDONDO ROAD, RIGHT INTO WALTER SISULU ROAD, LEFT INTO SPINE ROAD, RIGHT INTO 1ST AVE, LEFT INTO NABOOM ROAD MITCHELLS PLAIN AND RETURN ALONG THE SAME ROUTE. ADDITIONAL AUTHORITY _____ L80 KHAYELITSHA - WILLOWVALE _____ FROM TAXI RANK AT THE TREK GARAGE IN LANSDOWNE ROAD KHAYELITSHA, LEFT INTO MEW WAY, LEFT ONTO R300, ONTO N1 ALONG N1 TO BEAUFORT WEST, INTO DONKIN STREET, RIGHT INTO VOORTREKKER STREET, INTO R61, ALONG R61 TO ABERDEEN,

LEFT ONTO R57 TO GRAAFF REINET, THEN ALONG THE R61 TO QUEENSTOWN, COFIMVABA, TSOMO, NGQAMAKHWE, BUTTERWORTH, IDUTYWA STRAIGHT TO WILLOWVALE AND RETURN. 537 KHAYELITSHA - EAST LONDON _____ FROM THE TREK GARAGE IN LANSDOWNE ROAD KHAYELITSHA, LEFT INTO MEW WAY, LEFT ONTO N2, LEFT ONTO R300, ONTO N1, ALONG N1 UNTIL BEAUFORT WEST, RIGHT TNTO R61, ALONG R61 TOWARDS GRAAFF REINETTE, TURN RIGHT TO PORT ELIZABETH, THROUGH JANSENVILLE, SOMERSET EAST, ADELAIDE, FORT BEAUFORT, MADALA, ALICE, KING WILLIAMS TOWN TO EAST LONDON AND RETURN ALONG THE SAME ROUTE. C38 KHAYELITSHA - QUEENSTOWN _____ FROM THE TAXI RANK AT THE TREK GARAGE IN LANSDOWNE ROAD KHAYELITSHA, LEFT INTO MEW WAY, LEFT ONTO R300, ONTO N1, ALONG N1 TO BEAUFORT WEST, INTO DONKIN STREET, RIGHT INTO VOORTREKKER STREET, INTO R61, ALONG R61 TO ABERDEEN, LEFT ONTO R57 TO GRAAFF REINET, THEN ALONG THE R61 TO QUEENSTOWN, RIGHT INTO ROBERTSON ROAD, RIGHT INTO CALDERWOOD STREET TO TAXI RANK IN CALDERWOOD STREET QUEENSTOWN AND RETURN ALONG THE SAME ROUTE. F55 KHAYELITSHA - KING WILLIAMSTOWN -----FROM TAXI RANK AT THE TREK GARAGE IN KHAYELITSHA, INTO LANSDOWNE ROAD, LEFT INTO MEW WAY, RIGHT ONTO N2, ALONG N2 TO KING WILLIAMSTOWN AND RETURN ALONG THE SAME ROUTE. L79 KHAYELITSHA - LADY FRERE FROM TAXI RANK AT THE TREK GARAGE IN LANSDOWNE ROAD KHAYELITSHA, LEFT INTO MEW WAY, LEFT ONTO R300, ONTO N1 ALONG N1 TO BEAUFORT WEST INTO DONKIN STREET, RIGHT INTO VOORTREKKER STREET, INTO R61, ALONG R61 TO ABERDEEN, LEFT ONTO R57 TO GRAAF REINET, THEN ALONG THE R61 TO QUEENSTOWN, STRAIGHT TO LADY FRERE AND RETURN THE SAME ROUTE. E9 KHAYELITSHA - EAST LONDON _____ FROM TAXI RANK AT THE TREK GARAGE IN KHAYELITSHA, INTO LANSDOWNE ROAD, LEFTINTO MEW WAY, RIGHT ONTO N2, ALONG N2 TO KING WILLIAMSTOWN, ALONG N2 TO THE AMALINDA OFF-RAMP IN EAST LONDON, PROCEED ALONG THE OFF-RAMP TO THE STOP STREET, TURN RIGHT INTO VOORTREKKER ROAD AND PROCEED ALONG VOORTREKKER ROAD WHICH BECOMES AMALINDA MAIN ROAD TO THE FRERE HOSPITAL, TURN RIGHT INTO LENNOX ROAD AND PROCEED TO THE 4 WAY STOP AT THE ORIENTAL PLAZA, PROCEED ALONG MILNER ROAD TO THE STOP STREET, TURN RIGHT INTO ST. JOHN'S ROAD TO THE ROBOT, THEN TURN LEFT INTO NORTH WEST EXPRESS WAY, PROCEED ALONG NORTH WEST EXPRESS WAY WHICH BECOMES BUFFALO STREET, TURN INTO EAST LONDON TAXI CITY RANK AND RETURN. E98 KHAYELITSHA - UMTATA _____ FROM THE TAXI RANK AT THE TREK GARAGE IN LANSDOWNE ROAD KHAYELITSHA, LEFT INTO MEW WAY, LEFT ONTO R300, ONTO N1, ALONG N1 TO BEAUFORT WEST, INTO

DONKIN STREET, RIGHT INTO VOORTREKKER STREET, INTO R61, ALONG R61 TO ABERDEEN, LEFT ONTO R57 TO GRAAFF REINET, THEN ALONG THE R61 TO QUEENSTOWN, RIGHT INTO ROBERTSON ROAD, RIGHT INTO CALDERWOOD STREET TO TAXI RANK IN CALDERWOOD STREET QUEENSTOWN, INTO R61 TO TAXI RANK IN UMTATA AND RETURN ALONG THE SAME ROUTE. 060 KHAYELITSHA - MDANTSANE _____ FROM KHAYELITSHA LEFT INTO MEW WAY, LEFT ONTO R300, RIGHT ONTO N1 ALONG Ν1 TO BEAUFORT WEST RIGHT ONTO R61 TO ABERDEEN, RIGHT ONTO R63 TO KEISKAMMAHOEK, PROCEED ALONG R352 TO TANDALA, LEFT ONTO N2 TO KING WILLIAMS TOWN, RIGHT INTO WELLINGTON STREET TO TAXI RANK IN KING WILLIAMS TOWN, MDANTSANE AND RETURN THE SAME ROUTE. 061 KHAYELITSHA - MDANTSANE -------FROM KHAYELITSHA LEFT INTO MEW WAY, RIGHT ONTO N2, PAST SOMERSET WEST, GRABOUW, CALEDON, SWELLENDAM, RIVERSDALE, GEORGE, KNYSNA, HUMANSDORP, PORT ELIZABETH, GRAHAMSTOWN TO FISH RIVER NEAR PEDDIE AND RAY TO KING WILLIAMS TOWN MDANTSANE AND RETURN THE SAME ROUTE. E97 KHAYELITSHA - MDANTSANE _____ FROM TAXI RANK AT THE TREK GARAGE IN KHAYELITSHA, INTO LANSDOWNE ROAD, LEFT INTO MEW WAY, RIGHT ONTO N2, ALONG N2 TO PORT ELIZABETH, INTO R72, ALONG R72 TO TAXI RANK IN MDANTSANE AND RETURN ALONG THE SAME ROUTE SUBJECT TO THE CONDITION THAT ON THE FORWARD JOURNEY NO PASSENGERS ARE PICKED -UP AFTER LEAVING KHAYELITSHA AND ON THE RETURN JOURNEY NO PASSENGERS ARE DROPPED-OFF BEFORE REACHING KHAYELITSHA. M51 KHAYELITSHA - MATATIELE _____ FROM TAXI RANK AT THE TREK GARAGE IN LANSDOWNE ROAD KHAYELITSHA, LEFT INTO MEW-WAY, LEFT ONTO R300, ONTO N1 ALONG N1 TO BEAUFORT WEST, INTO DONKIN STREET, RIGHT INTO VOORTREKKER STREET, INTO R61 TO ABERDEEN, LEFT ONTO R57 TO GRAAF REINET, LEFT ONTO N10 TO MIDDELBURG, LEFT ONTO R58 TO STEYNSBURG, MOLTENO, DORDRECHT, ELLIOT, INDWE, MACLAER, MOUNT FLETCHER STRAIGHT TO MATATIELE AND RETURN THE SAME ROUTE. E20 KHAYELITSHA - TSOLO _____ FROM TAXI RANK AT THE TREK GARAGE KHAYELITSHA, INTO LANSDOWNE ROAD, LEFT INTO MEW WAY, LEFT ONTO N2, ALONG N2, LEFT ONTO R300 TOWARDS N1, ONTO N1, ALONG N1 TO RICHMOND, RIGHT ONTO R398, ALONG R398 TO MIDDELBURG, ONTO R56, ALONG R56 TO INDWE, RIGHT ONTO R396, ALONG R396 TO TAXI RANK AT TSOLO AND RETURN ALONG THE SAME ROUTE. F61 KHAYELITSHA - TELLE BRIDGE FROM TAXI RANK AT TREK GARAGE IN LANSDOWNE ROAD KHAYELITSHA, LEFT INTO MEW WAY, LEFT ONTO N2, ALONG N2 TO R300, ONTO R300 TO N1, ONTO N1 TO COLESBERG, RIGHT ONTO R58 TO LADY GREY, RIGHT ONTO R393 TO STERKSPRUIT ONTO PALMIET AΤ

TELLE BRIDGE AND RETURN ALONG THE SAME ROUTE. KHAYELITSHA - EAST LONDON _____ FROM KHAYELITSHA, LEFT ONTO R300, ONTO N1, ALONG N1, TO BEAUFORT WEST, RIGHT INTO R61 TOWARDS GRAAF REINET, PEASTON, THROUGH JANSENVILLE, SOMERSET, BISHO, MDANTSANE, EAST LONDON AND RETURN THE SAME ROUTE. KHAYELITSHA - JOHNANNESBURG _____ FROM KHAYELITSHA INTO MEW WAY, RIGHT INTO N2 LEFT TO R300 ONTO N1 ALONG N1TO LAINGSBURG, BEAUFORT WEST STRAIGHT INTO N1, THREE SISTER, TURN LEFT N12 VICTORIA WEST BRITSTOWN, HOPE TOWN, BLOEMHOF, KIMBERLEY, WARRENTON, HOPSTAD, VENTERSDORP, POTCHEFSTROOM, JOHANNESBURG AND RETURN. OP.8248188. (2) MALAHLANA MIKE MUTISE MM ID NO 5505125457088. (3) DISTRICT: WYNBERG. POSTAL ADDRESS: NO 43-241 GWALA STREET, MAKHAZA, KHAYELITSHA, 7784 C/O CODETA - KHAYELITSHA CODETA KUWAIT RANK; SOLOMON, TSHUKU AVE; TRUST FUND OFFICE, SITE C; KHAYELITSHA, 7784. (4) ADDITIONAL AUTHORITY, PERMIT NO. 1528255/3 FROM MALAHLANA MIKE MUTISE MM (14 X PASSENGERS, DISTRICT: WYNBERG). (5) 1 X 14 PASSENGERS. (6) THE CONVEYANCE OF TAXI PASSENGERS. (7) AUTHORITY: Permit No. 1528255/3 E47 KUWAIT KHAYELITSHA - MITCHELL'S PLAIN _____ FROM THE TAXI RANK IN KUWAIT KHAYELITSHA, RIGHT INTO SOLOMON TSHUKU DRIVE, RIGHT INTO LANSDOWNE ROAD, RIGHT INTO MEW WAY, RIGHT INTO SPINE ROAD, RIGHT INTO A Z BERMAN ROAD, LEFT INTO IMPERIAL ROAD, LEFT INTO 1ST AVENUE, LEFT INTO TAXI RANK AT MITCHELL'S PLAIN AND RETURN ALONG THE SAME ROUTE. E48 KUWAIT KHAYELITSHA - MITCHELL'S PLAIN _____ FROM THE TAXI RANK IN KUWAIT KHAYELITSHA, RIGHT INTO SOLOMON TSHUKU DRIVE, LEFT INTO LANSDOWNE ROAD, LEFT INTO SWARTKLIP ROAD, RIGHT INTO HIGHLANDS ROAD, LEFT INTO A Z BERMAN ROAD, RIGHT INTO IMPERIAL ROAD, LEFT INTO 1ST AVENUE, LEFT INTO TAXI RANK AT MITCHELL'S PLAIN AND RETURN ALONG THE SAME ROUTE. E49 SITE B KHAYELITSHA - MITCHELL'S PLAIN _____ FROM TAXI RANK AT SANLAM CENTRE, SITE B, KHAYELITSHA, LEFT INTO SULANI DRIVE, RIGHT INTO BONGA DRIVE, LEFT INTO PAMA ROAD, LEFT INTO MONGEZI STREET, LEFT INTO BONGA DRIVE, RIGHT INTO SPINE ROAD, RIGHT INTO SWARTKLIP ROAD, LEFT INTO IMPERIAL ROAD LEFT INTO 1ST AVENUE, RIGHT INTO 4TH AVENUE, LEFT INTO TAXI RANK AT MITCHELL'S PLAIN AND RETURN ALONG THE SAME ROUTE. E50 MACASSAR KHAYELITSHA - MITCHELLL'S PLAIN _____ FROM TAXI RANK AT NUWAYS MACASSAR, KHAYELITSHA, RIGHT INTO FUKUTHA STREET, RIGHT INTO WALTER SISULU ROAD, LEFT INTO STEVE BIKO ROAD, RIGHT INTO SWARTKLIP ROAD, LEFT INTO KATDORING STREET, INTO 1ST AVENUE, LEFT INTO 4TH AVENUE, LEFT INTO TAXI RANK AT MITCHELL'S PLAIN AND RETURN ALONG THE SAME ROUTE. E51 TOWN TWO KHAYELITSHA - MITCHELL'S PLAIN -----FROM TAXI RANK IN TOWN TWO, KHAYELITSHA, RIGHT INTO

LANSDOWNE ROAD, LEFT INTO SPINE ROAD, RIGHT INTO 1ST AVENUE, LEFT INTO NABOOM ROAD, MITCHELL'S PLAIN AND RETURN ALONG THE SAME ROUTE. E53 HARARE KHAYELITSHA - MITCHELL'S PLAIN _____ FROM TAXI RANK AT HARARE, KHAYELITSHA, LEFT INTO NCUMO ROAD, LEFT INTO NTLAZANE ROAD, LEFT INTO NCUMO ROAD, RIGHT INTO BUKWAYO STREET, LEFT INTO STEVE BIKO ROAD, RIGHT INTO MEW WAY, LEFT INTO SPINE ROAD, RIGHT INTO 1ST AVENUE, LEFT INTO NABOOM ROAD, MITCHELL'S PLAIN AND RETURN ALONG THE SAME ROUTE. E54 MAKAYA KHAYELITSHA - MITCHELL'S PLAIN _____ FROM TAXI RANK AT MAKAYA, KHAYELITSHA, RIGHT INTO OSCAR MPETA ROAD, RIGHT INTO JOE GQABI STREET, RIGHT INTO GOVAN MBEKI STREET, LEFT INTO OSCAR MPETA ROAD, RIGHT INTO THAMBO ROAD, LEFT INTO BATANDWA NDONDO ROAD, RIGHT INTO WALTER SISULU ROAD, LEFT INTO SPINE ROAD, RIGHT INTO 1ST AVENUE, LEFT INTO NABOOM ROAD MITCHELL'S PLAIN AND RETURN ALONG THE SAME ROUTE. ABOVE ROUTES ARE SUBJECT TO THE FOLLOWING CONDITIONS:-_____ A) THAT NO PASSENGERS ARE PICKED UP AT ANY OTHER RANK. B) THE VEHICLE MUST BE REGISTERED IN THE NAME OF THE OPERATING LICENCE HOLDER. C) THE HOLDER OF THIS LICENCE IS PROHIBITED FROM ENTERING INTO ANY AGREEMENT WHEREBY ANOTHER PARTY IS PERMITTED TO UNDERTAKE ROAD TRANSPORTATION FOR OWN GAIN UNDER AUTHORITY OF THIS LICENCE. D) THE COMPLETE ROUTE MUST BE TRAVERSED AND NOT ONLY A PORTION OF IT. E) THE AUTHORITY IS REVIEWABLE AT ANY TIME. SUBJECT TO THE CITY REQUIREMENTS -------F. THE AUTHORISED VEHICLE WHILST IN A PUBLIC TRANSPORT FACILITY, INCLUDING Α HOLDING AREA THAT IS PROVIDED FOR IT BY THE CITY OF CAPE TOWN, IS OPERATED IN ACCORDANCE WITH ANY MANAGEMENT PROCEDURES, AND/OR REGULATIONS THAT THE CITY HAS PUT IN PLACE AT THAT FACILITY. G. THE LICENCE HOLDER REMAINING A REGISTERED MEMBER OF THE TAXI ASSOCIATION OF WHICH HE OR SHE WAS A MEMBER AT THE DATE OF APPLICATION FOR THIS LICENCE.IN THE EVENT OF THE APPLICANT LEAVING HIS/HER TAXI ASSOCIATION OF WHICH HE/SHE WAS A MEMBER AT THE TIME OF GRANTING OF THIS OPERATING LICENCE THE APPLICANT SHALL FOREFEIT HIS/HER OPERATING LICENCE. ADDITIONAL ROUTES _____ L80.KHAYELITSHA - WILLOWVALE ------FROM TAXI RANK AT THE TREK GARAGE IN LANSDOWNE ROAD KHAYELITSHA, LEFT TNTO MEW WAY, LEFT ONTO R300, ONTO N1 ALONG N1 TO BEAUFORT WEST, INTO DONKIN STREET, RIGHT INTO VOORTREKKER STREET, INTO R61, ALONG R61 TO ABERDEEN, LEFT ONTO R57 TO GRAAFF REINET, THEN ALONG THE R61 TO QUEENSTOWN, COFIMVABA, TSOMO, NGQAMAKHWE, BUTTERWORTH, IDUTYWA STRAIGHT TO WILLOWVALE AND RETURN. 537.KHAYELITSHA - EAST LONDON _____

FROM THE TREK GARAGE IN LANSDOWNE ROAD KHAYELITSHA, LEFT INTO MEW WAY, LEFT ONTO N2, LEFT ONTO R300, ONTO N1, ALONG N1 UNTIL BEAUFORT WEST, RIGHT INTO R61, ALONG R61 TOWARDS GRAAFF REINETTE, TURN RIGHT TO PORT ELIZABETH, THROUGH JANSENVILLE, SOMERSET EAST, ADELAIDE, FORT BEAUFORT, MADALA, ALTCE. KING WILLIAMS TOWN TO EAST LONDON AND RETURN ALONG THE SAME ROUTE. C38.KHAYELITSHA - QUEENSTOWN _____. FROM THE TAXI RANK AT THE TREK GARAGE IN LANSDOWNE ROAD KHAYELITSHA, LEFT INTO MEW WAY, LEFT ONTO R300, ONTO N1, ALONG N1 TO BEAUFORT WEST, INTO DONKIN STREET, RIGHT INTO VOORTREKKER STREET, INTO R61, ALONG R61 TO ABERDEEN, LEFT ONTO R57 TO GRAAFF REINET, THEN ALONG THE R61 TO QUEENSTOWN, RIGHT INTO ROBERTSON ROAD, RIGHT INTO CALDERWOOD STREET TO TAXI RANK IN CALDERWOOD STREET QUEENSTOWN AND RETURN ALONG THE SAME ROUTE. F55.KHAYELITSHA - KING WILLIAMSTOWN FROM TAXI RANK AT THE TREK GARAGE IN KHAYELITSHA, INTO LANSDOWNE ROAD, LEFT INTO MEW WAY, RIGHT ONTO N2, ALONG N2 TO KING WILLIAMSTOWN AND RETURN ALONG THE SAME ROUTE. L79.KHAYELITSHA - LADY FRERE ------FROM TAXI RANK AT THE TREK GARAGE IN LANSDOWNE ROAD KHAYELITSHA, LEFT TNTO MEW WAY, LEFT ONTO R300, ONTO N1 ALONG N1 TO BEAUFORT WEST INTO DONKIN STREET, RIGHT INTO VOORTREKKER STREET, INTO R61, ALONG R61 TO ABERDEEN, LEFT ONTO R57 TO GRAAF REINET, THEN ALONG THE R61 TO QUEENSTOWN, STRAIGHT TO LADY FRERE AND RETURN THE SAME ROUTE. E9.KHAYELITSHA - EAST LONDON _____ FROM TAXI RANK AT THE TREK GARAGE IN KHAYELITSHA, INTO LANSDOWNE ROAD, LEFT INTO MEW WAY, RIGHT ONTO N2, ALONG N2 TO KING WILLIAMSTOWN, ALONG N2 TO THE AMALINDA OFF-RAMP IN EAST LONDON, PROCEED ALONG THE OFF-RAMP TO THE STOP STREET, TURN RIGHT INTO VOORTREKKER ROAD AND PROCEED ALONG VOORTREKKER ROAD WHICH BECOMES AMALINDA MAIN ROAD TO THE FRERE HOSPITAL, TURN RIGHT INTO LENNOX ROAD AND PROCEED TO THE 4 WAY STOP AT THE ORIENTAL PLAZA, PROCEED ALONG MILNER ROAD TO THE STOP STREET, TURN RIGHT INTO ST. JOHN'S ROAD TO THE ROBOT, THEN TURN LEFT INTO NORTH WEST EXPRESS WAY, PROCEED ALONG NORTH WEST EXPRESS WAY WHICH BECOMES BUFFALO STREET, TURN INTO EAST LONDON TAXI CITY RANK AND RETURN. E98.KHAYELITSHA - UMTATA _____ FROM THE TAXI RANK AT THE TREK GARAGE IN LANSDOWNE ROAD KHAYELITSHA, LEFT INTO MEW WAY, LEFT ONTO R300, ONTO N1, ALONG N1 TO BEAUFORT WEST, INTO DONKIN STREET, RIGHT INTO VOORTREKKER STREET, INTO R61, ALONG R61 TO ABERDEEN, LEFT ONTO R57 TO GRAAFF REINET, THEN ALONG THE R61 TO QUEENSTOWN, RIGHT INTO ROBERTSON ROAD, RIGHT INTO CALDERWOOD STREET TO TAXI RANK IN CALDERWOOD STREET QUEENSTOWN, INTO R61 TO TAXI RANK IN UMTATA AND RETURN ALONG THE SAME ROUTE.

060.KHAYELITSHA - MDANTSANE _____ FROM KHAYELITSHA LEFT INTO MEW WAY, LEFT ONTO R300, RIGHT ONTO N1 ALONG Ν1 TO BEAUFORT WEST RIGHT ONTO R61 TO ABERDEEN, RIGHT ONTO R63 TO KEISKAMMAHOEK, PROCEED ALONG R352 TO TANDALA, LEFT ONTO N2 TO KING WILLIAMS TOWN, RIGHT INTO WELLINGTON STREET TO TAXI RANK IN KING WILLIAMS TOWN, MDANTSANE AND RETURN THE SAME ROUTE. 061.KHAYELITSHA - MDANTSANE _____ FROM KHAYELITSHA LEFT INTO MEW WAY, RIGHT ONTO N2, PAST SOMERSET WEST, GRABOUW, CALEDON, SWELLENDAM, RIVERSDALE, GEORGE, KNYSNA, HUMANSDORP, PORT ELIZABETH, GRAHAMSTOWN TO FISH RIVER NEAR PEDDIE AND RAY TO KING WILLIAMS TOWN MDANTSANE AND RETURN THE SAME ROUTE. E97.KHAYELITSHA - MDANTSANE _____ FROM TAXI RANK AT THE TREK GARAGE IN KHAYELITSHA, INTO LANSDOWNE ROAD, LEFT INTO MEW WAY, RIGHT ONTO N2, ALONG N2 TO PORT ELIZABETH, INTO R72, ALONG R72 TO TAXI RANK IN MDANTSANE AND RETURN ALONG THE SAME ROUTE SUBJECT TO THE CONDITION THAT ON THE FORWARD JOURNEY NO PASSENGERS ARE PICKED -UP AFTER LEAVING KHAYELITSHA AND ON THE RETURN JOURNEY NO PASSENGERS ARE DROPPED-OFF BEFORE REACHING KHAYELITSHA. M51.KHAYELITSHA - MATATIELE _____ FROM TAXI RANK AT THE TREK GARAGE IN LANSDOWNE ROAD KHAYELITSHA, LEFT INTO MEW-WAY, LEFT ONTO R300, ONTO N1 ALONG N1 TO BEAUFORT WEST, INTO DONKIN STREET, RIGHT INTO VOORTREKKER STREET, INTO R61 TO ABERDEEN, LEFT ONTO R57 TO GRAAF REINET, LEFT ONTO N10 TO MIDDELBURG, LEFT ONTO R58 TO STEYNSBURG, MOLTENO, DORDRECHT, ELLIOT, INDWE, MACLAER, MOUNT FLETCHER STRAIGHT TO MATATIELE AND RETURN THE SAME ROUTE. E20.KHAYELITSHA - TSOLO ------FROM TAXI RANK AT THE TREK GARAGE KHAYELITSHA, INTO LANSDOWNE ROAD, LEFT INTO MEW WAY, LEFT ONTO N2, ALONG N2, LEFT ONTO R300 TOWARDS N1, ONTO N1, ALONG N1 TO RICHMOND, RIGHT ONTO R398, ALONG R398 TO MIDDELBURG, ONTO R56, ALONG R56 TO INDWE, RIGHT ONTO R396, ALONG R396 TO TAXI RANK AT TSOLO AND RETURN ALONG THE SAME ROUTE. F61.KHAYELITSHA - TELLE BRIDGE _____ FROM TAXI RANK AT TREK GARAGE IN LANSDOWNE ROAD KHAYELITSHA, LEFT INTO MEW WAY, LEFT ONTO N2, ALONG N2 TO R300, ONTO R300 TO N1, ONTO N1 TO COLESBERG, RIGHT ONTO R58 TO LADY GREY, RIGHT ONTO R393 TO STERKSPRUIT ONTO PALMIET AΤ TELLE BRIDGE AND RETURN ALONG THE SAME ROUTE. KHAYELITSHA - EAST LONDON _____ FROM KHAYELITSHA, LEFT ONTO R300, ONTO N1, ALONG N1, TO BEAUFORT WEST, RIGHT INTO R61 TOWARDS GRAAF REINET, PEASTON, THROUGH JANSENVILLE,

SOMERSET, BISHO, MDANTSANE, EAST LONDON AND RETURN THE SAME ROUTE.

KHAYELITSHA - JOHNANNESBURG _____ FROM KHAYELITSHA INTO MEW WAY, RIGHT INTO N2 LEFT TO R300 ONTO N1 ALONG Ν1 TO LAINGSBURG, BEAUFORT WEST STRAIGHT INTO N1, THREE SISTER, TURN LEFT N12 VICTORIA WEST BRITSTOWN, HOPE TOWN, BLOEMHOF, KIMBERLEY, WARRENTON, HOPSTAD, VENTERSDORP, POTCHEFSTROOM, JOHANNESBURG AND RETURN. OP.8248189. (2) MALAHLANA MIKE MUTISE MM ID NO 5505125457088. (3) DISTRICT: WYNBERG. POSTAL ADDRESS: NO 43-241 GWALA STREET, MAKHAZA, KHAYELITSHA, 7784 C/O CODETA - KHAYELITSHA CODETA KUWAIT RANK; SOLOMON, TSHUKU AVE; TRUST FUND OFFICE, SITE C; KHAYELITSHA, 7784. (4) ADDITIONAL AUTHORITY, PERMIT NO. 1510150/8 FROM MALAHLANA MIKE MUTISE MM (15 X PASSENGERS, DISTRICT: WYNBERG). (5) 1 X 15 PASSENGERS. (6) THE CONVEYANCE OF TAXI PASSENGERS. (7) AUTHORITY: Permit No. 1510150/8 E47 - KUWAIT KHAYELITSHA - MITCHELLS' PLAIN FROM THE TAXI RANK IN KUWAIT KHAYELITSHA, RIGHT INTO SOLOMON TSHUKU DRIVE, RIGHT INTO LANSDOWNE ROAD, RIGHT INTO MEW WAY, RIGHT INTO SPINE ROAD, RIGHT INTO A Z BERMAN ROAD, LEFT INTO IMPERIAL ROAD, LEFT INTO 1ST AVE, LEFT INTO TAXIR ANK AT MITCHELL'S PLAIN AND RETURN ALONG THE SAME ROUTE. E48 - KUWAIT KHAYELITSHA - MITCHELL'S PLAIN ***** FROM THE TAXI RANK IN KUWAIT KHAYELITSHA, RIGHT INTO SOLOMON TSHUKU DRIVE, LEFT INTO LANSDOWNE ROAD, LEFT INTO SWARTKLIP ROAD, RIGHT INTO HIGHLANDS ROAD, LEFT INTO A Z BERMAN ROAD, RIGHT INTO IMPERIAL ROAD, LEFT INTO 1ST AVE, LEFT INTO TAXI RANK AT MITCHELL'S PLAIN AND RETURN ALONG THE SAME ROUTE. E49 - SITE B KHAYELITSHA - MITCHELL'S PLAIN FROM TAXI RANK AT SANLAM CENTRE SITE B KHAYELITSHA, LEFT INTO SULANI DRIVE, RIGHT INTO BONGA DRIVE, LEFT INTO PAMA ROAD, LEFT INTO MONGEZI STREET, LEFT INTO BONGA DRIVE, RIGHT INTO SPINE ROAD, RIGHT INTO SWARTKLIP ROAD, LEFT INTO IMPERIAL ROAD, LEFT INTO 1ST AVE, RIGHT INTO 4TH AVE, LEFT INTO TAXI RANK AT MITCHELL'S PLAIN AND RETURN ALONG THE SAME ROUTE. E50 - MACASSAR KHAYELITSHA - MITCHELL'S PLAIN FROM TAXI RANK AT NUWAYS MACASSAR KHAYELITSHA, RIGHT INTO FUKUTHA STRAAT, RIGHT INTO WALTER SISULU ROAD, LEFT INTO STEVE BIKO ROAD, RIGHT INTO SWARTKLIP ROAD, LEFT INTO KATDORING STREET, INTO 1ST AVE, LEFT INTO 4TH AVE, LEFT INTO TAXI RANK AT MITCHELL'S PLAIN AND RETURN ALONG THE SAME ROUTE. C94 KHAYELITSHA - MITCHELL'S PLAIN ***** FROM TAXI RANK IN KHAYELITSHA, LEFT INTO SPINE ROAD, RIGHT INTO SWARTKLIP ROAD, INTO LUZUKO AND DRIFTSAND, INTO SWARTKLIP ROAD, RIGHT INTO IMPERIAL ROAD TO TOWN CENTRE MITCHELL'S PLAIN AND RETURN ALONG THE SAME ROUTE. ADDITIONAL AUTHORITY _____ L80 KHAYELITSHA - WILLOWVALE _____

FROM TAXI RANK AT THE TREK GARAGE IN LANSDOWNE ROAD KHAYELITSHA, LEFT TNTO MEW WAY, LEFT ONTO R300, ONTO N1 ALONG N1 TO BEAUFORT WEST, INTO DONKIN STREET, RIGHT INTO VOORTREKKER STREET, INTO R61, ALONG R61 TO ABERDEEN, LEFT ONTO R57 TO GRAAFF REINET, THEN ALONG THE R61 TO QUEENSTOWN, COFIMVABA, TSOMO, NGQAMAKHWE, BUTTERWORTH, IDUTYWA STRAIGHT TO WILLOWVALE AND RETURN. 537 KHAYELITSHA - EAST LONDON _____ FROM THE TREK GARAGE IN LANSDOWNE ROAD KHAYELITSHA, LEFT INTO MEW WAY, LEFT ONTO N2, LEFT ONTO R300, ONTO N1, ALONG N1 UNTIL BEAUFORT WEST, RIGHT INTO R61, ALONG R61 TOWARDS GRAAFF REINETTE, TURN RIGHT TO PORT ELIZABETH, THROUGH JANSENVILLE, SOMERSET EAST, ADELAIDE, FORT BEAUFORT, MADALA, ALTCE. KING WILLIAMS TOWN TO EAST LONDON AND RETURN ALONG THE SAME ROUTE. C38 KHAYELITSHA - OUEENSTOWN ------FROM THE TAXI RANK AT THE TREK GARAGE IN LANSDOWNE ROAD KHAYELITSHA, LEFT INTO MEW WAY, LEFT ONTO R300, ONTO N1, ALONG N1 TO BEAUFORT WEST, INTO DONKIN STREET, RIGHT INTO VOORTREKKER STREET, INTO R61, ALONG R61 TO ABERDEEN, LEFT ONTO R57 TO GRAAFF REINET, THEN ALONG THE R61 TO QUEENSTOWN, RIGHT INTO ROBERTSON ROAD, RIGHT INTO CALDERWOOD STREET TO TAXI RANK IN CALDERWOOD STREET OUEENSTOWN AND RETURN ALONG THE SAME ROUTE. F55 KHAYELITSHA - KING WILLIAMSTOWN _____ FROM TAXI RANK AT THE TREK GARAGE IN KHAYELITSHA, INTO LANSDOWNE ROAD, LEFT INTO MEW WAY, RIGHT ONTO N2, ALONG N2 TO KING WILLIAMSTOWN AND RETURN ALONG THE SAME ROUTE. L79 KHAYELITSHA - LADY FRERE FROM TAXI RANK AT THE TREK GARAGE IN LANSDOWNE ROAD KHAYELITSHA, LEFT INTO MEW WAY, LEFT ONTO R300, ONTO N1 ALONG N1 TO BEAUFORT WEST INTO DONKIN STREET, RIGHT INTO VOORTREKKER STREET, INTO R61, ALONG R61 TO ABERDEEN, LEFT ONTO R57 TO GRAAF REINET, THEN ALONG THE R61 TO QUEENSTOWN, STRAIGHT TO LADY FRERE AND RETURN THE SAME ROUTE. E9 KHAYELITSHA - EAST LONDON _____ FROM TAXI RANK AT THE TREK GARAGE IN KHAYELITSHA, INTO LANSDOWNE ROAD, LEFT INTO MEW WAY, RIGHT ONTO N2, ALONG N2 TO KING WILLIAMSTOWN, ALONG N2 TO THE AMALINDA OFF-RAMP IN EAST LONDON, PROCEED ALONG THE OFF-RAMP TO THE STOP STREET, TURN RIGHT INTO VOORTREKKER ROAD AND PROCEED ALONG VOORTREKKER ROAD WHICH BECOMES AMALINDA MAIN ROAD TO THE FRERE HOSPITAL, TURN RIGHT INTO LENNOX ROAD AND PROCEED TO THE 4 WAY STOP AT THE ORIENTAL PLAZA, PROCEED ALONG MILNER ROAD TO THE STOP STREET, TURN RIGHT INTO ST. JOHN'S ROAD TO THE ROBOT, THEN TURN LEFT INTO NORTH WEST EXPRESS WAY, PROCEED ALONG NORTH WEST EXPRESS WAY WHICH BECOMES BUFFALO STREET, TURN INTO EAST LONDON TAXI CITY RANK AND RETURN.

MEW

E98 KHAYELITSHA - UMTATA _____ FROM THE TAXI RANK AT THE TREK GARAGE IN LANSDOWNE ROAD KHAYELITSHA, LEFT INTO MEW WAY, LEFT ONTO R300, ONTO N1, ALONG N1 TO BEAUFORT WEST, INTO DONKIN STREET, RIGHT INTO VOORTREKKER STREET, INTO R61, ALONG R61 TO ABERDEEN, LEFT ONTO R57 TO GRAAFF REINET, THEN ALONG THE R61 TO QUEENSTOWN, RIGHT INTO ROBERTSON ROAD, RIGHT INTO CALDERWOOD STREET TO TAXI RANK IN CALDERWOOD STREET QUEENSTOWN, INTO R61 TO TAXI RANK IN UMTATA AND RETURN ALONG THE SAME ROUTE. 060 KHAYELITSHA - MDANTSANE _____ FROM KHAYELITSHA LEFT INTO MEW WAY, LEFT ONTO R300, RIGHT ONTO N1 ALONG Ν1 TO BEAUFORT WEST RIGHT ONTO R61 TO ABERDEEN, RIGHT ONTO R63 TO KEISKAMMAHOEK, PROCEED ALONG R352 TO TANDALA, LEFT ONTO N2 TO KING WILLIAMS TOWN, RIGHT INTO WELLINGTON STREET TO TAXI RANK IN KING WILLIAMS TOWN, MDANTSANE AND RETURN THE SAME ROUTE. 061 KHAYELITSHA - MDANTSANE _____ FROM KHAYELITSHA LEFT INTO MEW WAY, RIGHT ONTO N2, PAST SOMERSET WEST, GRABOUW, CALEDON, SWELLENDAM, RIVERSDALE, GEORGE, KNYSNA, HUMANSDORP, PORT ELIZABETH, GRAHAMSTOWN TO FISH RIVER NEAR PEDDIE AND RAY TO KING WILLIAMS TOWN MDANTSANE AND RETURN THE SAME ROUTE. E97 KHAYELITSHA - MDANTSANE _____ FROM TAXI RANK AT THE TREK GARAGE IN KHAYELITSHA, INTO LANSDOWNE ROAD, LEFT INTO MEW WAY, RIGHT ONTO N2, ALONG N2 TO PORT ELIZABETH, INTO R72, ALONG R72 TO TAXI RANK IN MDANTSANE AND RETURN ALONG THE SAME ROUTE SUBJECT TO THE CONDITION THAT ON THE FORWARD JOURNEY NO PASSENGERS ARE PICKED -UP AFTER LEAVING KHAYELITSHA AND ON THE RETURN JOURNEY NO PASSENGERS ARE DROPPED-OFF BEFORE REACHING KHAYELITSHA. M51 KHAYELITSHA - MATATIELE _____ FROM TAXI RANK AT THE TREK GARAGE IN LANSDOWNE ROAD KHAYELITSHA, LEFT TNTO MEW-WAY, LEFT ONTO R300, ONTO N1 ALONG N1 TO BEAUFORT WEST, INTO DONKIN STREET, RIGHT INTO VOORTREKKER STREET, INTO R61 TO ABERDEEN, LEFT ONTO R57 TO GRAAF REINET, LEFT ONTO N10 TO MIDDELBURG, LEFT ONTO R58 TO STEYNSBURG, MOLTENO, DORDRECHT, ELLIOT, INDWE, MACLAER, MOUNT FLETCHER STRAIGHT TO MATATIELE AND RETURN THE SAME ROUTE. E20 KHAYELITSHA - TSOLO FROM TAXI RANK AT THE TREK GARAGE KHAYELITSHA, INTO LANSDOWNE ROAD, LEFT INTO MEW WAY, LEFT ONTO N2, ALONG N2, LEFT ONTO R300 TOWARDS N1, ONTO N1, ALONG N1 TO RICHMOND, RIGHT ONTO R398, ALONG R398 TO MIDDELBURG, ONTO R56, ALONG R56 TO INDWE, RIGHT ONTO R396, ALONG R396 TO TAXI RANK AT TSOLO AND RETURN ALONG THE SAME ROUTE. F61 KHAYELITSHA - TELLE BRIDGE -------FROM TAXI RANK AT TREK GARAGE IN LANSDOWNE ROAD KHAYELITSHA, LEFT INTO

WAY, LEFT ONTO N2, ALONG N2 TO R300, ONTO R300 TO N1, ONTO N1 TO COLESBERG, RIGHT ONTO R58 TO LADY GREY, RIGHT ONTO R393 TO STERKSPRUIT ONTO PALMIET AΤ TELLE BRIDGE AND RETURN ALONG THE SAME ROUTE. KHAYELITSHA - EAST LONDON _____ FROM KHAYELITSHA, LEFT ONTO R300, ONTO N1, ALONG N1, TO BEAUFORT WEST, RIGHT INTO R61 TOWARDS GRAAF REINET, PEASTON, THROUGH JANSENVILLE, SOMERSET, BISHO, MDANTSANE, EAST LONDON AND RETURN THE SAME ROUTE. KHAYELITSHA - JOHNANNESBURG _____ FROM KHAYELITSHA INTO MEW WAY, RIGHT INTO N2 LEFT TO R300 ONTO N1 ALONG Ν1 TO LAINGSBURG, BEAUFORT WEST STRAIGHT INTO N1, THREE SISTER, TURN LEFT N12 VICTORIA WEST BRITSTOWN, HOPE TOWN, BLOEMHOF, KIMBERLEY, WARRENTON, HOPSTAD, VENTERSDORP, POTCHEFSTROOM, JOHANNESBURG AND RETURN. OP.8248191. (2) LUSAWANA THEMBINKOSI BEZIL TL ID NO 7006056205081. (3) DISTRICT: WYNBERG. POSTAL ADDRESS: 88 B KTC, LONGO STREET, NYANGA, 7750 C/O CODETA - KHAYELITSHA CODETA KUWAIT RANK; SOLOMON, TSHUKU AVE; TRUST FUND OFFICE, SITE C; KHAYELITSHA, 7784. (4) ADDITIONAL AUTHORITY, PERMIT NO. 1538428/4 FROM LUSAWANA THEMBINKOSI BEZIL TL (15 X PASSENGERS, DISTRICT: WYNBERG). (5) 1 X 15 PASSENGERS. (6) THE CONVEYANCE OF TAXI PASSENGERS. (7) AUTHORITY: Permit No. 1538428/4 C94 KHAYELITSHA - MITCHELL'S PLAIN _____ FROM TAXI RANK IN KHAYELITSHA, LEFT INTO SPINE ROAD, RIGHT INTO SWARTKLIP ROAD, INTO LUZUKO AND DRIFTSAND, INTO SWARTKLIP ROAD, RIGHT INTO IMPERIAL ROAD TO TOWN CENTRE, MITCHELL'S PLAIN AND RETURN ALONG THE SAME ROUTE. E47 KUWAIT KHAYELITSHA - MITCHELL'S PLAIN _____ FROM THE TAXI RANK IN KUWAIT KHAYELITSHA, RIGHT INTO SOLOMON TSHUKU DRIVE, RIGHT INTO LANSDOWNE ROAD, RIGHT INTO MEW WAY, RIGHT INTO SPINE ROAD, RIGHT INTO A Z BERMAN ROAD, LEFT INTO IMPERIAL ROAD, LEFT INTO 1ST AVENUE, LEFT INTO TAXI RANK AT MITCHELL'S PLAIN AND RETURN ALONG THE SAME ROUTE. E48 KUWAIT KHAYELITSHA - MITCHELL'S PLAIN _____ FROM THE TAXI RANK IN KUWAIT KHAYELITSHA, RIGHT INTO SOLOMON TSHUKU DRIVE, LEFT INTO LANSDOWNE ROAD, LEFT INTO SWARTKLIP ROAD, RIGHT INTO HIGHLANDS ROAD, LEFT INTO A Z BERMAN ROAD, RIGHT INTO IMPERIAL ROAD, LEFT INTO 1ST AVENUE, LEFT INTO TAXI RANK AT MITCHELL'S PLAIN AND RETURN ALONG THE SAME ROUTE. E49 SITE B KHAYELITSHA - MITCHELL'S PLAIN _____ FROM TAXI RANK AT SANLAM CENTRE, SITE B, KHAYELITSHA, LEFT INTO SULANI DRIVE, RIGHT INTO BONGA DRIVE, LEFT INTO PAMA ROAD, LEFT INTO MONGEZI STREET, LEFT INTO BONGA DRIVE, RIGHT INTO SPINE ROAD, RIGHT INTO SWARTKLIP ROAD, LEFT INTO IMPERIAL ROAD LEFT INTO 1ST AVENUE, RIGHT INTO 4TH AVENUE, LEFT INTO TAXI RANK AT MITCHELL'S PLAIN AND RETURN ALONG THE SAME ROUTE. E50 MACASSAR KHAYELITSHA - MITCHELLL'S PLAIN

_____ FROM TAXI RANK AT NUWAYS MACASSAR, KHAYELITSHA, RIGHT INTO FUKUTHA STREET, RIGHT INTO WALTER SISULU ROAD, LEFT INTO STEVE BIKO ROAD, RIGHT INTO SWARTKLIP ROAD, LEFT INTO KATDORING STREET, INTO 1ST AVENUE, LEFT INTO 4TH AVENUE, LEFT INTO TAXI RANK AT MITCHELL'S PLAIN AND RETURN ALONG THE SAME ROUTE. ADDITIONAL AUTHORITY _____ L80 KHAYELITSHA - WILLOWVALE _____ FROM TAXI RANK AT THE TREK GARAGE IN LANSDOWNE ROAD KHAYELITSHA, LEFT INTO MEW WAY, LEFT ONTO R300, ONTO N1 ALONG N1 TO BEAUFORT WEST, INTO DONKIN STREET, RIGHT INTO VOORTREKKER STREET, INTO R61, ALONG R61 TO ABERDEEN, LEFT ONTO R57 TO GRAAFF REINET, THEN ALONG THE R61 TO QUEENSTOWN, COFIMVABA, TSOMO, NGQAMAKHWE, BUTTERWORTH, IDUTYWA STRAIGHT TO WILLOWVALE AND RETURN. 537 KHAYELITSHA - EAST LONDON _____ FROM THE TREK GARAGE IN LANSDOWNE ROAD KHAYELITSHA, LEFT INTO MEW WAY, LEFT ONTO N2, LEFT ONTO R300, ONTO N1, ALONG N1 UNTIL BEAUFORT WEST, RIGHT INTO R61, ALONG R61 TOWARDS GRAAFF REINETTE, TURN RIGHT TO PORT ELIZABETH, THROUGH JANSENVILLE, SOMERSET EAST, ADELAIDE, FORT BEAUFORT, MADALA, ALTCE. KING WILLIAMS TOWN TO EAST LONDON AND RETURN ALONG THE SAME ROUTE. C38 KHAYELITSHA - QUEENSTOWN FROM THE TAXI RANK AT THE TREK GARAGE IN LANSDOWNE ROAD KHAYELITSHA, LEFT INTO MEW WAY, LEFT ONTO R300, ONTO N1, ALONG N1 TO BEAUFORT WEST, INTO DONKIN STREET, RIGHT INTO VOORTREKKER STREET, INTO R61, ALONG R61 TO ABERDEEN, LEFT ONTO R57 TO GRAAFF REINET, THEN ALONG THE R61 TO QUEENSTOWN, RIGHT INTO ROBERTSON ROAD, RIGHT INTO CALDERWOOD STREET TO TAXI RANK IN CALDERWOOD STREET QUEENSTOWN AND RETURN ALONG THE SAME ROUTE. F55 KHAYELITSHA - KING WILLIAMSTOWN _____ FROM TAXI RANK AT THE TREK GARAGE IN KHAYELITSHA, INTO LANSDOWNE ROAD, LEFT INTO MEW WAY, RIGHT ONTO N2, ALONG N2 TO KING WILLIAMSTOWN AND RETURN ALONG THE SAME ROUTE. L79 KHAYELITSHA - LADY FRERE _____ FROM TAXI RANK AT THE TREK GARAGE IN LANSDOWNE ROAD KHAYELITSHA, LEFT INTO MEW WAY, LEFT ONTO R300, ONTO N1 ALONG N1 TO BEAUFORT WEST INTO DONKIN STREET, RIGHT INTO VOORTREKKER STREET, INTO R61, ALONG R61 TO ABERDEEN, LEFT ONTO R57 TO GRAAF REINET, THEN ALONG THE R61 TO QUEENSTOWN, STRAIGHT TO LADY FRERE AND RETURN THE SAME ROUTE. E9 KHAYELITSHA - EAST LONDON _____ FROM TAXI RANK AT THE TREK GARAGE IN KHAYELITSHA, INTO LANSDOWNE ROAD, LEFT

INTO MEW WAY, RIGHT ONTO N2, ALONG N2 TO KING WILLIAMSTOWN, ALONG N2 TO THE AMALINDA OFF-RAMP IN EAST LONDON, PROCEED ALONG THE OFF-RAMP TO THE STOP STREET, TURN RIGHT INTO VOORTREKKER ROAD AND PROCEED ALONG VOORTREKKER ROAD WHICH BECOMES AMALINDA MAIN ROAD TO THE FRERE HOSPITAL, TURN RIGHT INTO LENNOX ROAD AND PROCEED TO THE 4 WAY STOP AT THE ORIENTAL PLAZA, PROCEED ALONG MILNER ROAD TO THE STOP STREET, TURN RIGHT INTO ST. JOHN'S ROAD TO THE ROBOT, THEN TURN LEFT INTO NORTH WEST EXPRESS WAY, PROCEED ALONG NORTH WEST EXPRESS WAY WHICH BECOMES BUFFALO STREET, TURN INTO EAST LONDON TAXI CITY RANK AND RETURN. E98 KHAYELITSHA - UMTATA -------FROM THE TAXI RANK AT THE TREK GARAGE IN LANSDOWNE ROAD KHAYELITSHA, LEFT INTO MEW WAY, LEFT ONTO R300, ONTO N1, ALONG N1 TO BEAUFORT WEST, INTO DONKIN STREET, RIGHT INTO VOORTREKKER STREET, INTO R61, ALONG R61 TO ABERDEEN, LEFT ONTO R57 TO GRAAFF REINET, THEN ALONG THE R61 TO OUEENSTOWN, RIGHT INTO ROBERTSON ROAD, RIGHT INTO CALDERWOOD STREET TO TAXI RANK IN CALDERWOOD STREET QUEENSTOWN, INTO R61 TO TAXI RANK IN UMTATA AND RETURN ALONG THE SAME ROUTE. 060 KHAYELITSHA - MDANTSANE _____ FROM KHAYELITSHA LEFT INTO MEW WAY, LEFT ONTO R300, RIGHT ONTO N1 ALONG Ν1 TO BEAUFORT WEST RIGHT ONTO R61 TO ABERDEEN, RIGHT ONTO R63 TO KEISKAMMAHOEK, PROCEED ALONG R352 TO TANDALA, LEFT ONTO N2 TO KING WILLIAMS TOWN, RIGHT INTO WELLINGTON STREET TO TAXI RANK IN KING WILLIAMS TOWN, MDANTSANE AND RETURN THE SAME ROUTE. 061 KHAYELITSHA - MDANTSANE _____ FROM KHAYELITSHA LEFT INTO MEW WAY, RIGHT ONTO N2, PAST SOMERSET WEST, GRABOUW, CALEDON, SWELLENDAM, RIVERSDALE, GEORGE, KNYSNA, HUMANSDORP, PORT ELIZABETH, GRAHAMSTOWN TO FISH RIVER NEAR PEDDIE AND RAY TO KING WILLIAMS TOWN MDANTSANE AND RETURN THE SAME ROUTE. E97 KHAYELITSHA - MDANTSANE _____ FROM TAXI RANK AT THE TREK GARAGE IN KHAYELITSHA, INTO LANSDOWNE ROAD, LEFT INTO MEW WAY, RIGHT ONTO N2, ALONG N2 TO PORT ELIZABETH, INTO R72, ALONG R72 TO TAXI RANK IN MDANTSANE AND RETURN ALONG THE SAME ROUTE SUBJECT TO THE CONDITION THAT ON THE FORWARD JOURNEY NO PASSENGERS ARE PICKED -UP AFTER LEAVING KHAYELITSHA AND ON THE RETURN JOURNEY NO PASSENGERS ARE DROPPED-OFF BEFORE REACHING KHAYELITSHA. M51 KHAYELITSHA - MATATIELE _____ FROM TAXI RANK AT THE TREK GARAGE IN LANSDOWNE ROAD KHAYELITSHA, LEFT TNTO MEW-WAY, LEFT ONTO R300, ONTO N1 ALONG N1 TO BEAUFORT WEST, INTO DONKIN STREET, RIGHT INTO VOORTREKKER STREET, INTO R61 TO ABERDEEN, LEFT ONTO R57 TO GRAAF REINET, LEFT ONTO N10 TO MIDDELBURG, LEFT ONTO R58 TO STEYNSBURG, MOLTENO, DORDRECHT, ELLIOT, INDWE, MACLAER, MOUNT FLETCHER STRAIGHT TO MATATIELE AND RETURN THE SAME ROUTE.

E20 KHAYELITSHA - TSOLO _____ FROM TAXI RANK AT THE TREK GARAGE KHAYELITSHA, INTO LANSDOWNE ROAD, LEFT INTO MEW WAY, LEFT ONTO N2, ALONG N2, LEFT ONTO R300 TOWARDS N1, ONTO N1, ALONG N1 TO RICHMOND, RIGHT ONTO R398, ALONG R398 TO MIDDELBURG, ONTO R56. ALONG R56 TO INDWE, RIGHT ONTO R396, ALONG R396 TO TAXI RANK AT TSOLO AND RETURN ALONG THE SAME ROUTE. F61 KHAYELITSHA - TELLE BRIDGE _____ FROM TAXI RANK AT TREK GARAGE IN LANSDOWNE ROAD KHAYELITSHA, LEFT INTO MEW WAY, LEFT ONTO N2, ALONG N2 TO R300, ONTO R300 TO N1, ONTO N1 TO COLESBERG, RIGHT ONTO R58 TO LADY GREY, RIGHT ONTO R393 TO STERKSPRUIT ONTO PALMIET ΑТ TELLE BRIDGE AND RETURN ALONG THE SAME ROUTE. KHAYELITSHA - EAST LONDON _____ FROM KHAYELITSHA, LEFT ONTO R300, ONTO N1, ALONG N1, TO BEAUFORT WEST, RIGHT INTO R61 TOWARDS GRAAF REINET, PEASTON, THROUGH JANSENVILLE, SOMERSET, BISHO, MDANTSANE, EAST LONDON AND RETURN THE SAME ROUTE. KHAYELITSHA - JOHNANNESBURG _____ FROM KHAYELITSHA INTO MEW WAY, RIGHT INTO N2 LEFT TO R300 ONTO N1 ALONG Ν1 TO LAINGSBURG, BEAUFORT WEST STRAIGHT INTO N1, THREE SISTER, TURN LEFT N12 VICTORIA WEST BRITSTOWN, HOPE TOWN, BLOEMHOF, KIMBERLEY, WARRENTON, HOPSTAD, VENTERSDORP, POTCHEFSTROOM, JOHANNESBURG AND RETURN. OP.8248192. (2) SIBIZO FANELE BENJAMIN F ID NO 5211285576086. (3) DISTRICT: WYNBERG. POSTAL ADDRESS: NY 61 NO.71, GUGULETU, 7750 C/O CODETA - KHAYELITSHA CODETA KUWAIT RANK; SOLOMON, TSHUKU AVE; TRUST FUND OFFICE, SITE C; KHAYELITSHA, 7784. (4) ADDITIONAL AUTHORITY, PERMIT NO. 1786295/1 FROM SIBIZO FANELE BENJAMIN F (15 X PASSENGERS, DISTRICT: WYNBERG). (5) 1 X 15 PASSENGERS. (6) THE CONVEYANCE OF TAXI PASSENGERS. (7) AUTHORITY: Permit No. 1786295/1 C94 KHAYELITSHA - MITCHELLS PLAIN FROM TAXI RANK IN KHAYELITSHA, LEFT INTO SPINE ROAD, RIGHT INTO SWARTKLIP ROAD, INTO LUZUKO AND DRIFTSAND, INTO SWARTKLIP ROAD, RIGHT INTO IMPERIAL ROAD TO TOWN CENTRE MITCHELLS PLAIN AND RETURN ALONG THE SAME ROUTE E47 KUWAIT KHAYELITSHA - MITCHELLS PLAIN _____ FROM THE TAXI RANK IN KUWAIT KHAYELITSHA, RIGHT INTO SOLOMON TSHUKU DRIVE, RIGHT INTO LASNSDOWNE ROAD, RIGHT INTO MEW WAY, RIGHT INTO SPINE ROAD, RIGHT INTO A Z BERMAN ROAD, LEFT INTO IMPERIAL ROAD, LEFT INTO 1ST AVE, LEFT INTO TAXI RANK AT MITCHELLS PLAIN AND RETURN ALONG THE SAME ROUTE E48 KUWAIT KHAYELITSHA - MITCHELLS PLAIN _____ FROM THE TAXI RANK IN KUWAIT KHAYELITSHA, RIGHT INTO SOLOMON TSHUKU DRIVE. LEFT INTO LASNSDOWNE ROAD, LEFT INTO SWARTKLIP ROAD, RIGHT INTO HIGHLANDS ROAD, LEFT INTO A Z BERMAN ROAD, RIGHT INTO IMPERIAL ROAD, LEFT INTO 1ST AVE, LEFT INTO TAXI RANK AT MITCHELLS PLAIN AND RETURN ALONG THE SAME ROUTE.

E49 SITE B, KHAYELITSHA - MITCHELL'S PLAIN _____ FROM TAXI RANK AT SANLAM CENTRE SITE B KHAYELITSHA, LEFT INTO SULANI DRIVE, RIGHT INTO BONGA DRIVE, LEFT INTO PAMA ROAD, LEFT INTO MONGEZI TREET, LEFT INTO BONGA DRIVE, RIGHT INTO SPINE ROAD, RIGHT INTO SWARTKLIP ROAD, LEFT INTO IMPERIAL ROAD, LEFT INTO 1ST AVE, RIGHT INTO 4TH AVE, LEFT INTO TAXI RANK AT MITCHELLS PLAIN AND RETURN ALONG THE SAME ROUTE. E50 MACASSAR KHAYELITSHA - MITCHELL'S PLAIN _____ FROM TAXI RANK AT NUWAYS MACASSAR KHAYELITSHA, RIGHT INTO FUKUTHA STRAAT, RIGHT INTO WALTER SISULU ROAD, LEFT INTO STEVE BIKO ROAD, RIGHT INTO SWARTKLIP ROAD, LEFT INTO KATDORING STREET, INTO 1ST AVE, LEFT INTO 4TH AVE, LEFT INTO TAXI RANK AT MITCHELLS PLAIN AND RETURN ALONG THE SAME ROUTE. E51 TOWN TWO KHAYELITSHA - MITCHELLS PLAIN _____ FROM TAXI RANK IN TOWN TWO KHAYELITSHA, RIGHT INTO LANSDOWNE ROAD, LEFT INTO SPINE ROAD, RIGHT INTO 1ST AVE, LEFT INTO NABOOM ROAD MITCHELLS PLAIN AND RETURN ALONG THE SAME ROUTE. E52 LUZUKO RANK KHAYELITSHA - MITCHELLS PLAIN -----FROM THE LUZUKO TAXI RANK KHAYELITSHA, RIGHT INTO SWARTKLIP ROAD, LEFT INTO SHERFIELD ROAD, INTO A Z BERMAN ROAD, RIGHT INTO 8TH AVE, LEFT INTO 1ST AVE, RIGHT INTO NABOOM ROAD MITCHELLS PLAIN AND RETURN ALONG THE SAME ROUTE. E53 HARARE KHAYELITSHA - MITCHELLS PLAIN FROM TAXI RANK AT HARARE KHAYELITSHA, LEFT INTO NCUMO ROAD, LEFT INTO NTLAZANE ROAD, LEFT INTO NCUMO ROAD, RIGHT INTO BUKWAYO STREET, LEFT INTO STEVE BIKO ROAD, RIGHT INTO MEW WAY, LEFT INTO SPINE ROAD, RIGHT INTO 1ST AVE, LEFT INTO NABOOM ROAD MITCHELLS PLAIN AND RETURN ALONG THE SAME ROUTE. E54 MAKAYA KHAYELITSHA - MITCHELLS PLAIN _____ FROM TAXI RANK AT MAKAYA KHAYELITSHA, RIGHT INTO OSCAR MPETA ROAD, RIGHT INTO JOE GOABI STREET, RIGHT INTO GOVAN MBEKI STREET, LEFT INTO OSCAR MPETA ROAD, RIGHT INTO THAMBO ROAD, LEFT INTO BATANDWA NDONDO ROAD, RIGHT INTO WALTER SISULU ROAD, LEFT INTO SPINE ROAD, RIGHT INTO 1ST AVE, LEFT INTO NABOOM ROAD MITCHELLS PLAIN AND RETURN ALONG THE SAME ROUTE. ADDITIONAL AUTHORITY _____ L80 KHAYELITSHA - WILLOWVALE ------FROM TAXI RANK AT THE TREK GARAGE IN LANSDOWNE ROAD KHAYELITSHA, LEFT TNTO MEW WAY, LEFT ONTO R300, ONTO N1 ALONG N1 TO BEAUFORT WEST, INTO DONKIN STREET, RIGHT INTO VOORTREKKER STREET, INTO R61, ALONG R61 TO ABERDEEN, LEFT ONTO R57 TO GRAAFF REINET, THEN ALONG THE R61 TO QUEENSTOWN, COFIMVABA, TSOMO, NGQAMAKHWE, BUTTERWORTH, IDUTYWA STRAIGHT TO WILLOWVALE AND RETURN. 537 KHAYELITSHA - EAST LONDON ------

FROM THE TREK GARAGE IN LANSDOWNE ROAD KHAYELITSHA, LEFT INTO MEW WAY, LEFT ONTO N2, LEFT ONTO R300, ONTO N1, ALONG N1 UNTIL BEAUFORT WEST, RIGHT INTO R61, ALONG R61 TOWARDS GRAAFF REINETTE, TURN RIGHT TO PORT ELIZABETH, THROUGH JANSENVILLE, SOMERSET EAST, ADELAIDE, FORT BEAUFORT, MADALA, ALTCE. KING WILLIAMS TOWN TO EAST LONDON AND RETURN ALONG THE SAME ROUTE. C38 KHAYELITSHA - QUEENSTOWN _____ FROM THE TAXI RANK AT THE TREK GARAGE IN LANSDOWNE ROAD KHAYELITSHA, LEFT INTO MEW WAY, LEFT ONTO R300, ONTO N1, ALONG N1 TO BEAUFORT WEST, INTO DONKIN STREET, RIGHT INTO VOORTREKKER STREET, INTO R61, ALONG R61 TO ABERDEEN, LEFT ONTO R57 TO GRAAFF REINET, THEN ALONG THE R61 TO QUEENSTOWN, RIGHT INTO ROBERTSON ROAD, RIGHT INTO CALDERWOOD STREET TO TAXI RANK IN CALDERWOOD STREET QUEENSTOWN AND RETURN ALONG THE SAME ROUTE. F55 KHAYELITSHA - KING WILLIAMSTOWN _____ FROM TAXI RANK AT THE TREK GARAGE IN KHAYELITSHA, INTO LANSDOWNE ROAD, LEFT INTO MEW WAY, RIGHT ONTO N2, ALONG N2 TO KING WILLIAMSTOWN AND RETURN ALONG THE SAME ROUTE. L79 KHAYELITSHA - LADY FRERE ------FROM TAXI RANK AT THE TREK GARAGE IN LANSDOWNE ROAD KHAYELITSHA, LEFT TNTO MEW WAY, LEFT ONTO R300, ONTO N1 ALONG N1 TO BEAUFORT WEST INTO DONKIN STREET, RIGHT INTO VOORTREKKER STREET, INTO R61, ALONG R61 TO ABERDEEN, LEFT ONTO R57 TO GRAAF REINET, THEN ALONG THE R61 TO QUEENSTOWN, STRAIGHT TO LADY FRERE AND RETURN THE SAME ROUTE. E9 KHAYELITSHA - EAST LONDON _____ FROM TAXI RANK AT THE TREK GARAGE IN KHAYELITSHA, INTO LANSDOWNE ROAD, LEFT INTO MEW WAY, RIGHT ONTO N2, ALONG N2 TO KING WILLIAMSTOWN, ALONG N2 TO THE AMALINDA OFF-RAMP IN EAST LONDON, PROCEED ALONG THE OFF-RAMP TO THE STOP STREET, TURN RIGHT INTO VOORTREKKER ROAD AND PROCEED ALONG VOORTREKKER ROAD WHICH BECOMES AMALINDA MAIN ROAD TO THE FRERE HOSPITAL, TURN RIGHT INTO LENNOX ROAD AND PROCEED TO THE 4 WAY STOP AT THE ORIENTAL PLAZA, PROCEED ALONG MILNER ROAD TO THE STOP STREET, TURN RIGHT INTO ST. JOHN'S ROAD TO THE ROBOT, THEN TURN LEFT INTO NORTH WEST EXPRESS WAY, PROCEED ALONG NORTH WEST EXPRESS WAY WHICH BECOMES BUFFALO STREET, TURN INTO EAST LONDON TAXI CITY RANK AND RETURN. E98 KHAYELITSHA - UMTATA _____ FROM THE TAXI RANK AT THE TREK GARAGE IN LANSDOWNE ROAD KHAYELITSHA, LEFT INTO MEW WAY, LEFT ONTO R300, ONTO N1, ALONG N1 TO BEAUFORT WEST, INTO DONKIN STREET, RIGHT INTO VOORTREKKER STREET, INTO R61, ALONG R61 TO ABERDEEN, LEFT ONTO R57 TO GRAAFF REINET, THEN ALONG THE R61 TO QUEENSTOWN, RIGHT INTO ROBERTSON ROAD, RIGHT INTO CALDERWOOD STREET TO TAXI RANK IN CALDERWOOD STREET QUEENSTOWN, INTO R61 TO TAXI RANK IN UMTATA AND RETURN ALONG THE SAME ROUTE.

060 KHAYELITSHA - MDANTSANE _____ FROM KHAYELITSHA LEFT INTO MEW WAY, LEFT ONTO R300, RIGHT ONTO N1 ALONG Ν1 TO BEAUFORT WEST RIGHT ONTO R61 TO ABERDEEN, RIGHT ONTO R63 TO KEISKAMMAHOEK, PROCEED ALONG R352 TO TANDALA, LEFT ONTO N2 TO KING WILLIAMS TOWN, RIGHT INTO WELLINGTON STREET TO TAXI RANK IN KING WILLIAMS TOWN, MDANTSANE AND RETURN THE SAME ROUTE. 061 KHAYELITSHA - MDANTSANE _____. FROM KHAYELITSHA LEFT INTO MEW WAY, RIGHT ONTO N2, PAST SOMERSET WEST, GRABOUW, CALEDON, SWELLENDAM, RIVERSDALE, GEORGE, KNYSNA, HUMANSDORP, PORT ELIZABETH, GRAHAMSTOWN TO FISH RIVER NEAR PEDDIE AND RAY TO KING WILLIAMS TOWN MDANTSANE AND RETURN THE SAME ROUTE. E97 KHAYELITSHA - MDANTSANE _____ FROM TAXI RANK AT THE TREK GARAGE IN KHAYELITSHA, INTO LANSDOWNE ROAD, LEFT INTO MEW WAY, RIGHT ONTO N2, ALONG N2 TO PORT ELIZABETH, INTO R72, ALONG R72 TO TAXI RANK IN MDANTSANE AND RETURN ALONG THE SAME ROUTE SUBJECT TO THE CONDITION THAT ON THE FORWARD JOURNEY NO PASSENGERS ARE PICKED -UP AFTER LEAVING KHAYELITSHA AND ON THE RETURN JOURNEY NO PASSENGERS ARE DROPPED-OFF BEFORE REACHING KHAYELITSHA. M51 KHAYELITSHA - MATATIELE _____ FROM TAXI RANK AT THE TREK GARAGE IN LANSDOWNE ROAD KHAYELITSHA, LEFT INTO MEW-WAY, LEFT ONTO R300, ONTO N1 ALONG N1 TO BEAUFORT WEST, INTO DONKIN STREET, RIGHT INTO VOORTREKKER STREET, INTO R61 TO ABERDEEN, LEFT ONTO R57 TO GRAAF REINET, LEFT ONTO N10 TO MIDDELBURG, LEFT ONTO R58 TO STEYNSBURG, MOLTENO, DORDRECHT, ELLIOT, INDWE, MACLAER, MOUNT FLETCHER STRAIGHT TO MATATIELE AND RETURN THE SAME ROUTE. E20 KHAYELITSHA - TSOLO _____ FROM TAXI RANK AT THE TREK GARAGE KHAYELITSHA, INTO LANSDOWNE ROAD, LEFT INTO MEW WAY, LEFT ONTO N2, ALONG N2, LEFT ONTO R300 TOWARDS N1, ONTO N1, ALONG N1 TO RICHMOND, RIGHT ONTO R398, ALONG R398 TO MIDDELBURG, ONTO R56, ALONG R56 TO INDWE, RIGHT ONTO R396, ALONG R396 TO TAXI RANK AT TSOLO AND RETURN ALONG THE SAME ROUTE. F61 KHAYELITSHA - TELLE BRIDGE _____ FROM TAXI RANK AT TREK GARAGE IN LANSDOWNE ROAD KHAYELITSHA, LEFT INTO MEW WAY, LEFT ONTO N2, ALONG N2 TO R300, ONTO R300 TO N1, ONTO N1 TO COLESBERG, RIGHT ONTO R58 TO LADY GREY, RIGHT ONTO R393 TO STERKSPRUIT ONTO PALMIET AΤ TELLE BRIDGE AND RETURN ALONG THE SAME ROUTE. KHAYELITSHA - EAST LONDON _____ FROM KHAYELITSHA, LEFT ONTO R300, ONTO N1, ALONG N1, TO BEAUFORT WEST, RIGHT INTO R61 TOWARDS GRAAF REINET, PEASTON, THROUGH JANSENVILLE,

SOMERSET, BISHO, MDANTSANE, EAST LONDON AND RETURN THE SAME ROUTE.

KHAYELITSHA - JOHNANNESBURG _____ FROM KHAYELITSHA INTO MEW WAY, RIGHT INTO N2 LEFT TO R300 ONTO N1 ALONG Ν1 TO LAINGSBURG, BEAUFORT WEST STRAIGHT INTO N1, THREE SISTER, TURN LEFT N12 VICTORIA WEST BRITSTOWN, HOPE TOWN, BLOEMHOF, KIMBERLEY, WARRENTON, HOPSTAD, VENTERSDORP, POTCHEFSTROOM, JOHANNESBURG AND RETURN. OP.8248193. (2) DYAKALASHE VAKUTSHIWO V ID NO 6503065752088. (3) DISTRICT: WYNBERG. POSTAL ADDRESS: 40058 BANINZI STREET, MAKAZA, KHAYELITSHA, 7784 C/O CODETA - KHAYELITSHA CODETA KUWAIT RANK; SOLOMON, TSHUKU AVE; TRUST FUND OFFICE, SITE C; KHAYELITSHA, 7784. (4) ADDITIONAL AUTHORITY, PERMIT NO. 1532652/2 FROM DYAKALASHE VAKUTSHIWO V (12 X PASSENGERS, DISTRICT: WYNBERG). (5) 1 X 12 PASSENGERS. (6) THE CONVEYANCE OF TAXI PASSENGERS. (7) AUTHORITY: Permit No. 1532652/2 C94 KHAYELITSHA - MITCHELL'S PLAIN FROM TAXI RANK IN KHAYELITSHA, LEFT INTO SPINE ROAD, RIGHT INTO SWARTKLIP ROAD, INTO LUZUKO AND DRIFTSAND, INTO SWARTKLIP ROAD, RIGHT INTO IMPERIAL ROAD TO TOWN CENTRE, MITCHELL'S PLAIN AND RETURN ALONG THE SAME ROUTE. E47 KUWAIT KHAYELITSHA - MITCHELL'S PLAIN -----FROM THE TAXI RANK IN KUWAIT KHAYELITSHA, RIGHT INTO SOLOMON TSHUKU DRIVE, RIGHT INTO LANSDOWNE ROAD, RIGHT INTO MEW WAY, RIGHT INTO SPINE ROAD, RIGHT INTO A Z BERMAN ROAD, LEFT INTO IMPERIAL ROAD, LEFT INTO 1ST AVENUE, LEFT INTO TAXI RANK AT MITCHELL'S PLAIN AND RETURN ALONG THE SAME ROUTE. E48 KUWAIT KHAYELITSHA - MITCHELL'S PLAIN _____ FROM THE TAXI RANK IN KUWAIT KHAYELITSHA, RIGHT INTO SOLOMON TSHUKU DRIVE, LEFT INTO LANSDOWNE ROAD, LEFT INTO SWARTKLIP ROAD, RIGHT INTO HIGHLANDS ROAD, LEFT INTO A Z BERMAN ROAD, RIGHT INTO IMPERIAL ROAD, LEFT INTO 1ST AVENUE, LEFT INTO TAXI RANK AT MITCHELL'S PLAIN AND RETURN ALONG THE SAME ROUTE. E49 SITE B KHAYELITSHA - MITCHELL'S PLAIN ------FROM TAXI RANK AT SANLAM CENTRE, SITE B, KHAYELITSHA, LEFT INTO SULANI DRIVE, RIGHT INTO BONGA DRIVE, LEFT INTO PAMA ROAD, LEFT INTO MONGEZI STREET, LEFT INTO BONGA DRIVE, RIGHT INTO SPINE ROAD, RIGHT INTO SWARTKLIP ROAD, LEFT INTO IMPERIAL ROAD LEFT INTO 1ST AVENUE, RIGHT INTO 4TH AVENUE, LEFT INTO TAXI RANK AT MITCHELL'S PLAIN AND RETURN ALONG THE SAME ROUTE. E50 MACASSAR KHAYELITSHA - MITCHELLL'S PLAIN _____ FROM TAXI RANK AT NUWAYS MACASSAR, KHAYELITSHA, RIGHT INTO FUKUTHA STREET, RIGHT INTO WALTER SISULU ROAD, LEFT INTO STEVE BIKO ROAD, RIGHT INTO SWARTKLIP ROAD, LEFT INTO KATDORING STREET, INTO 1ST AVENUE, LEFT INTO 4TH AVENUE, LEFT INTO TAXI RANK AT MITCHELL'S PLAIN AND RETURN ALONG THE SAME ROUTE. E51 TOWN TWO KHAYELITSHA - MITCHELL'S PLAIN _____ FROM TAXI RANK IN TOWN TWO, KHAYELITSHA, RIGHT INTO

LANSDOWNE ROAD, LEFT INTO SPINE ROAD, RIGHT INTO 1ST AVENUE, LEFT INTO NABOOM ROAD, MITCHELL'S PLAIN AND RETURN ALONG THE SAME ROUTE. E52 LUZUKO RANK KHAYELITSHA - MITCHELL'S PLAIN _____ FROM THE LUZUKO TAXI RANK, KHAYELITSHA, RIGHT INTO SWARTKLIP ROAD, LEFT INTO SHERFIELD ROAD, INTO A Z BERMAN ROAD, RIGHT INTO 8TH AVENUE, LEFT INTO 1ST AVENUE RIGHT INTO NABOOM ROAD, MITCHELL'S PLAIN AND RETURN ALONG THE SAME ROUTE. E53 HARARE KHAYELITSHA - MITCHELL'S PLAIN _____ FROM TAXI RANK AT HARARE, KHAYELITSHA, LEFT INTO NCUMO ROAD, LEFT INTO NTLAZANE ROAD, LEFT INTO NCUMO ROAD, RIGHT INTO BUKWAYO STREET, LEFT INTO STEVE BIKO ROAD, RIGHT INTO MEW WAY, LEFT INTO SPINE ROAD, RIGHT INTO 1ST AVENUE, LEFT INTO NABOOM ROAD, MITCHELL'S PLAIN AND RETURN ALONG THE SAME ROUTE. E54 MAKAYA KHAYELITSHA - MITCHELL'S PLAIN FROM TAXI RANK AT MAKAYA, KHAYELITSHA, RIGHT INTO OSCAR MPETA ROAD, RIGHT INTO JOE GQABI STREET, RIGHT INTO GOVAN MBEKI STREET, LEFT INTO OSCAR MPETA ROAD, RIGHT INTO THAMBO ROAD, LEFT INTO BATANDWA NDONDO ROAD, RIGHT INTO WALTER SISULU ROAD, LEFT INTO SPINE ROAD, RIGHT INTO 1ST AVENUE, LEFT INTO NABOOM ROAD MITCHELL'S PLAIN AND RETURN ALONG THE SAME ROUTE. ADDITIONAL AUTHORITY ------L80 KHAYELITSHA - WILLOWVALE _____ FROM TAXI RANK AT THE TREK GARAGE IN LANSDOWNE ROAD KHAYELITSHA, LEFT TNTO MEW WAY, LEFT ONTO R300, ONTO N1 ALONG N1 TO BEAUFORT WEST, INTO DONKIN STREET, RIGHT INTO VOORTREKKER STREET, INTO R61, ALONG R61 TO ABERDEEN, LEFT ONTO R57 TO GRAAFF REINET, THEN ALONG THE R61 TO QUEENSTOWN, COFIMVABA, TSOMO, NGQAMAKHWE, BUTTERWORTH, IDUTYWA STRAIGHT TO WILLOWVALE AND RETURN. 537 KHAYELITSHA - EAST LONDON _____ FROM THE TREK GARAGE IN LANSDOWNE ROAD KHAYELITSHA, LEFT INTO MEW WAY, LEFTONTO N2, LEFT ONTO R300, ONTO N1, ALONG N1 UNTIL BEAUFORT WEST, RIGHT TNTO R61, ALONG R61 TOWARDS GRAAFF REINETTE, TURN RIGHT TO PORT ELIZABETH, THROUGH JANSENVILLE, SOMERSET EAST, ADELAIDE, FORT BEAUFORT, MADALA, ALICE, KING WILLIAMS TOWN TO EAST LONDON AND RETURN ALONG THE SAME ROUTE. C38 KHAYELITSHA - QUEENSTOWN _____ FROM THE TAXI RANK AT THE TREK GARAGE IN LANSDOWNE ROAD KHAYELITSHA, LEFT INTO MEW WAY, LEFT ONTO R300, ONTO N1, ALONG N1 TO BEAUFORT WEST, INTO DONKIN STREET, RIGHT INTO VOORTREKKER STREET, INTO R61, ALONG R61 TO ABERDEEN, LEFT ONTO R57 TO GRAAFF REINET, THEN ALONG THE R61 TO QUEENSTOWN, RIGHT INTO ROBERTSON ROAD, RIGHT INTO CALDERWOOD STREET TO TAXI RANK IN CALDERWOOD STREET QUEENSTOWN AND RETURN ALONG THE SAME ROUTE. F55 KHAYELITSHA - KING WILLIAMSTOWN

_____ FROM TAXI RANK AT THE TREK GARAGE IN KHAYELITSHA, INTO LANSDOWNE ROAD, LEFT INTO MEW WAY, RIGHT ONTO N2, ALONG N2 TO KING WILLIAMSTOWN AND RETURN ALONG THE SAME ROUTE. L79 KHAYELITSHA - LADY FRERE _____ FROM TAXI RANK AT THE TREK GARAGE IN LANSDOWNE ROAD KHAYELITSHA, LEFT TNTO MEW WAY, LEFT ONTO R300, ONTO N1 ALONG N1 TO BEAUFORT WEST INTO DONKIN STREET, RIGHT INTO VOORTREKKER STREET, INTO R61, ALONG R61 TO ABERDEEN, LEFT ONTO R57 TO GRAAF REINET, THEN ALONG THE R61 TO QUEENSTOWN, STRAIGHT TO LADY FRERE AND RETURN THE SAME ROUTE. E9 KHAYELITSHA - EAST LONDON _____ FROM TAXI RANK AT THE TREK GARAGE IN KHAYELITSHA, INTO LANSDOWNE ROAD, LEFT INTO MEW WAY, RIGHT ONTO N2, ALONG N2 TO KING WILLIAMSTOWN, ALONG N2 TO THEAMALINDA OFF-RAMP IN EAST LONDON, PROCEED ALONG THE OFF-RAMP TO THE STOP STREET, TURN RIGHT INTO VOORTREKKER ROAD AND PROCEED ALONG VOORTREKKER ROAD WHICH BECOMES AMALINDA MAIN ROAD TO THE FRERE HOSPITAL, TURN RIGHT INTO LENNOX ROAD AND PROCEED TO THE 4 WAY STOP AT THE ORIENTAL PLAZA, PROCEED ALONG MILNER ROAD TO THE STOP STREET, TURN RIGHT INTO ST. JOHN'S ROAD TO THE ROBOT, THEN TURN LEFT INTO NORTH WEST EXPRESS WAY, PROCEED ALONG NORTH WEST EXPRESS WAY WHICH BECOMES BUFFALO STREET, TURN INTO EAST LONDON TAXI CITY RANK AND RETURN. E98 KHAYELITSHA - UMTATA _____ FROM THE TAXI RANK AT THE TREK GARAGE IN LANSDOWNE ROAD KHAYELITSHA, LEFT INTO MEW WAY, LEFT ONTO R300, ONTO N1, ALONG N1 TO BEAUFORT WEST, INTO DONKIN STREET, RIGHT INTO VOORTREKKER STREET, INTO R61, ALONG R61 TO ABERDEEN, LEFT ONTO R57 TO GRAAFF REINET, THEN ALONG THE R61 TO QUEENSTOWN, RIGHT INTO ROBERTSON ROAD, RIGHT INTO CALDERWOOD STREET TO TAXI RANK IN CALDERWOOD STREET QUEENSTOWN, INTO R61 TO TAXI RANK IN UMTATA AND RETURN ALONG THE SAME ROUTE. 060 KHAYELITSHA - MDANTSANE FROM KHAYELITSHA LEFT INTO MEW WAY, LEFT ONTO R300, RIGHT ONTO N1 ALONG Ν1 TO BEAUFORT WEST RIGHT ONTO R61 TO ABERDEEN, RIGHT ONTO R63 TO KEISKAMMAHOEK, PROCEED ALONG R352 TO TANDALA, LEFT ONTO N2 TO KING WILLIAMS TOWN, RIGHT INTO WELLINGTON STREET TO TAXI RANK IN KING WILLIAMS TOWN, MDANTSANE AND RETURN THE SAME ROUTE. 061 KHAYELITSHA - MDANTSANE -------FROM KHAYELITSHA LEFT INTO MEW WAY, RIGHT ONTO N2, PAST SOMERSET WEST, GRABOUW, CALEDON, SWELLENDAM, RIVERSDALE, GEORGE, KNYSNA, HUMANSDORP, PORT ELIZABETH, GRAHAMSTOWN TO FISH RIVER NEAR PEDDIE AND RAY TO KING WILLIAMS TOWN MDANTSANE AND RETURN THE SAME ROUTE. E97 KHAYELITSHA - MDANTSANE _____

FROM TAXI RANK AT THE TREK GARAGE IN KHAYELITSHA, INTO LANSDOWNE ROAD, LEFT INTO MEW WAY, RIGHT ONTO N2, ALONG N2 TO PORT ELIZABETH, INTO R72, ALONG R72 TO TAXI RANK IN MDANTSANE AND RETURN ALONG THE SAME ROUTE SUBJECT TO THE CONDITION THAT ON THE FORWARD JOURNEY NO PASSENGERS ARE PICKED -UP AFTER LEAVING KHAYELITSHA AND ON THE RETURN JOURNEY NO PASSENGERS ARE DROPPED-OFF BEFORE REACHING KHAYELITSHA. M51 KHAYELITSHA - MATATIELE _____ FROM TAXI RANK AT THE TREK GARAGE IN LANSDOWNE ROAD KHAYELITSHA, LEFT TNTO MEW-WAY, LEFT ONTO R300, ONTO N1 ALONG N1 TO BEAUFORT WEST, INTO DONKIN STREET, RIGHT INTO VOORTREKKER STREET, INTO R61 TO ABERDEEN, LEFT ONTO R57 TO GRAAF REINET, LEFT ONTO N10 TO MIDDELBURG, LEFT ONTO R58 TO STEYNSBURG, MOLTENO, DORDRECHT, ELLIOT, INDWE, MACLAER, MOUNT FLETCHER STRAIGHT TO MATATIELE AND RETURN THE SAME ROUTE. E20 KHAYELITSHA - TSOLO FROM TAXI RANK AT THE TREK GARAGE KHAYELITSHA, INTO LANSDOWNE ROAD, LEFT INTO MEW WAY, LEFT ONTO N2, ALONG N2, LEFT ONTO R300 TOWARDS N1, ONTO N1, ALONG N1 TO RICHMOND, RIGHT ONTO R398, ALONG R398 TO MIDDELBURG, ONTO R56, ALONG R56 TO INDWE, RIGHT ONTO R396, ALONG R396 TO TAXI RANK AT TSOLO AND RETURN ALONG THE SAME ROUTE. F61 KHAYELITSHA - TELLE BRIDGE FROM TAXI RANK AT TREK GARAGE IN LANSDOWNE ROAD KHAYELITSHA, LEFT INTO MEW WAY, LEFT ONTO N2, ALONG N2 TO R300, ONTO R300 TO N1, ONTO N1 TO COLESBERG, RIGHT ONTO R58 TO LADY GREY, RIGHT ONTO R393 TO STERKSPRUIT ONTO PALMIET AТ TELLE BRIDGE AND RETURN ALONG THE SAME ROUTE. KHAYELITSHA - EAST LONDON ------FROM KHAYELITSHA, LEFT ONTO R300, ONTO N1, ALONG N1, TO BEAUFORT WEST, RIGHT INTO R61 TOWARDS GRAAF REINET, PEASTON, THROUGH JANSENVILLE, SOMERSET, BISHO, MDANTSANE, EAST LONDON AND RETURN THE SAME ROUTE. KHAYELITSHA - JOHNANNESBURG _____ FROM KHAYELITSHA INTO MEW WAY, RIGHT INTO N2 LEFT TO R300 ONTO N1 ALONG Ν1 TO LAINGSBURG, BEAUFORT WEST STRAIGHT INTO N1, THREE SISTER, TURN LEFT N12 VICTORIA WEST BRITSTOWN, HOPE TOWN, BLOEMHOF, KIMBERLEY, WARRENTON, HOPSTAD, VENTERSDORP, POTCHEFSTROOM, JOHANNESBURG AND RETURN. OP.8248194. (2) DYAKALASHE VAKUTSHIWO V ID NO 6503065752088. (3) DISTRICT: WYNBERG. POSTAL ADDRESS: 40058 BANINZI STREET, MAKAZA, KHAYELITSHA, 7784 C/O CODETA - KHAYELITSHA CODETA KUWAIT RANK; SOLOMON, TSHUKU AVE; TRUST FUND OFFICE, SITE C; KHAYELITSHA, 7784. (4) ADDITIONAL AUTHORITY, PERMIT NO. 1787397/2 FROM DYAKALASHE VAKUTSHIWO V (15 X PASSENGERS, DISTRICT: WYNBERG). (5) 1 X 15 PASSENGERS. (6) THE CONVEYANCE OF TAXI PASSENGERS. (7) AUTHORITY: Permit No. 1787397/2 C94 KHAYELITSHA - MITCHELLS PLAIN

_____ FROM TAXI RANK IN KHAYELITSHA, LEFT INTO SPINE ROAD, RIGHT INTO SWARTKLIP ROAD, INTO LUZUKO AND DRIFTSAND, INTO SWARTKLIP ROAD, RIGHT INTO IMPERIAL ROAD TO TOWN CENTRE MITCHELLS PLAIN AND RETURN ALONG THE SAME ROUTE. E47 KUWAIT KHAYELITSHA - MITCHELL'S PLAIN FROM THE TAXI RANK IN KUWAIT KHAYELITSHA, RIGHT INTO SOLOMON TSHUKU DRIVE, RIGHT INTO LASNSDOWNE ROAD, RIGHT INTO MEW WAY, RIGHT INTO SPINE ROAD, RIGHT INTO A Z BERMAN ROAD, LEFT INTO IMPERIAL ROAD, LEFT INTO 1ST AVE, LEFT INTO TAXI RANK AT MITCHELLS PLAIN AND RETURN ALONG THE SAME ROUTE. E48 KUWAIT KHAYELITSHA - MITCHELLS PLAIN _____ FROM THE TAXI RANK IN KUWAIT KHAYELITSHA, RIGHT INTO SOLOMON TSHUKU DRIVE, LEFT INTO LASNSDOWNE ROAD, LEFT INTO SWARTKLIP ROAD, RIGHT INTO HIGHLANDS ROAD, LEFT INTO A Z BERMAN ROAD, RIGHT INTO IMPERIAL ROAD, LEFT INTO 1ST AVE, LEFT INTO TAXI RANK AT MITCHELLS PLAIN AND RETURN ALONG THE SAME ROUTE. E49 SITE B KHAYELITSHA - MITCHELLS PLAIN _____ FROM TAXI RANK AT SANLAM CENTRE SITE B KHAYELITSHA, LEFT INTO SULANI DRIVE, RIGHT INTO BONGA DRIVE, LEFT INTO PAMA ROAD, LEFT INTO MONGEZI TREET, LEFT INTO BONGA DRIVE, RIGHT INTO SPINE ROAD, RIGHT INTO SWARTKLIP ROAD, LEFT INTO IMPERIAL ROAD, LEFT INTO 1ST AVE, RIGHT INTO 4TH AVE, LEFT INTO TAXI RANK AT MITCHELLS PLAIN AND RETURN ALONG THE SAME ROUTE. E50 MACASSAR KHAYELITSHA - MITCHELLS PLAIN ______ FROM TAXI RANK AT NUWAYS MACASSAR KHAYELITSHA, RIGHT INTO FUKUTHA STRAAT, RIGHT INTO WALTER SISULU ROAD, LEFT INTO STEVE BIKO ROAD, RIGHT INTO SWARTKLIP ROAD, LEFT INTO KATDORING STREET, INTO 1ST AVE, LEFT INTO 4TH AVE, LEFT INTO TAXI RANK AT MITCHELLS PLAIN AND RETURN ALONG THE SAME ROUTE. E51 TOWN TWO KHAYELITSHA - MITCHELLS PLAIN _____ FROM TAXI RANK IN TOWN TWO KHAYELITSHA, RIGHT INTO LANSDOWNE ROAD, LEFT INTO SPINE ROAD, RIGHT INTO 1ST AVE, LEFT INTO NABOOM ROAD MITCHELLS PLAIN AND RETURN ALONG THE SAME ROUTE. E52 LUZUKO RANK KHAYELITSHA - MITCHELL'S PLAIN _____ FROM THE LUZUKO TAXI RANK KHAYELITSHA, RIGHT INTO SWARTKLIP ROAD, LEFT INTO SHERFIELD ROAD, INTO A Z BERMAN ROAD, RIGHT INTO 8TH AVE, LEFT INTO 1ST AVE, RIGHT INTO NABOOM ROAD MITCHELLS PLAIN AND RETURN ALONG THE SAME ROUTE. E53 HARARE KHAYELITSHA - MITCHELLS PLAIN _____ FROM TAXI RANK AT HARARE KHAYELITSHA, LEFT INTO NCUMO ROAD, LEFT INTO NTLAZANE ROAD, LEFT INTO NCUMO ROAD, RIGHT INTO BUKWAYO STREET, LEFT INTO STEVE BIKO ROAD, RIGHT INTO MEW WAY, LEFT INTO SPINE ROAD, RIGHT INTO 1ST AVE, LEFT INTO NABOOM ROAD MITCHELLS PLAIN AND RETURN ALONG THE SAME ROUTE. E54 MAKAYA KHAYELITSHA - MITCHELLS PLAIN _____ FROM TAXI RANK AT MAKAYA KHAYELITSHA, RIGHT INTO OSCAR MPETA ROAD, RIGHT

No. 35484 601

INTO JOE GQABI STREET, RIGHT INTO GOVAN MBEKI STREET, LEFT INTO OSCAR MPETA ROAD, RIGHT INTO THAMBO ROAD, LEFT INTO BATANDWA NDONDO ROAD, RIGHT INTO WALTER SISULU ROAD, LEFT INTO SPINE ROAD, RIGHT INTO 1ST AVE, LEFT INTO NABOOM ROAD MITCHELLS PLAIN AND RETURN ALONG THE SAME ROUTE. ADDITIONAL AUTHORITY ------L80 KHAYELITSHA - WILLOWVALE _____ FROM TAXI RANK AT THE TREK GARAGE IN LANSDOWNE ROAD KHAYELITSHA, LEFT TNTO MEW WAY, LEFT ONTO R300, ONTO N1 ALONG N1 TO BEAUFORT WEST, INTO DONKIN STREET, RIGHT INTO VOORTREKKER STREET, INTO R61, ALONG R61 TO ABERDEEN, LEFT ONTO R57 TO GRAAFF REINET, THEN ALONG THE R61 TO QUEENSTOWN, COFIMVABA, TSOMO, NGQAMAKHWE, BUTTERWORTH, IDUTYWA STRAIGHT TO WILLOWVALE AND RETURN. 537 KHAYELITSHA - EAST LONDON FROM THE TREK GARAGE IN LANSDOWNE ROAD KHAYELITSHA, LEFT INTO MEW WAY, LEFT ONTO N2, LEFT ONTO R300, ONTO N1, ALONG N1 UNTIL BEAUFORT WEST, RIGHT INTO R61, ALONG R61 TOWARDS GRAAFF REINETTE, TURN RIGHT TO PORT ELIZABETH, THROUGH JANSENVILLE, SOMERSET EAST, ADELAIDE, FORT BEAUFORT, MADALA, ALICE, KING WILLIAMS TOWN TO EAST LONDON AND RETURN ALONG THE SAME ROUTE. C38 KHAYELITSHA - QUEENSTOWN _____ FROM THE TAXI RANK AT THE TREK GARAGE IN LANSDOWNE ROAD KHAYELITSHA, LEFT INTO MEW WAY, LEFT ONTO R300, ONTO N1, ALONG N1 TO BEAUFORT WEST, INTO DONKIN STREET, RIGHT INTO VOORTREKKER STREET, INTO R61, ALONG R61 TO ABERDEEN, LEFT ONTO R57 TO GRAAFF REINET, THEN ALONG THE R61 TO QUEENSTOWN, RIGHT INTO ROBERTSON ROAD, RIGHT INTO CALDERWOOD STREET TO TAXI RANK IN CALDERWOOD STREET QUEENSTOWN AND RETURN ALONG THE SAME ROUTE. F55 KHAYELITSHA - KING WILLIAMSTOWN _____ FROM TAXI RANK AT THE TREK GARAGE IN KHAYELITSHA, INTO LANSDOWNE ROAD, LEFT INTO MEW WAY, RIGHT ONTO N2, ALONG N2 TO KING WILLIAMSTOWN AND RETURN ALONG THE SAME ROUTE. L79 KHAYELITSHA - LADY FRERE _____ FROM TAXI RANK AT THE TREK GARAGE IN LANSDOWNE ROAD KHAYELITSHA, LEFT INTO MEW WAY, LEFT ONTO R300, ONTO N1 ALONG N1 TO BEAUFORT WEST INTO DONKIN STREET, RIGHT INTO VOORTREKKER STREET, INTO R61, ALONG R61 TO ABERDEEN, LEFT ONTO R57 TO GRAAF REINET, THEN ALONG THE R61 TO QUEENSTOWN, STRAIGHT TO LADY FRERE AND RETURN THE SAME ROUTE. E9 KHAYELITSHA - EAST LONDON FROM TAXI RANK AT THE TREK GARAGE IN KHAYELITSHA, INTO LANSDOWNE ROAD, LEFT INTO MEW WAY, RIGHT ONTO N2, ALONG N2 TO KING WILLIAMSTOWN, ALONG N2 TO THE AMALINDA OFF-RAMP IN EAST LONDON, PROCEED ALONG THE OFF-RAMP TO THE STOP

STREET, TURN RIGHT INTO VOORTREKKER ROAD AND PROCEED ALONG VOORTREKKER ROAD WHICH BECOMES AMALINDA MAIN ROAD TO THE FRERE HOSPITAL, TURN RIGHT INTO LENNOX ROAD AND PROCEED TO THE 4 WAY STOP AT THE ORIENTAL PLAZA, PROCEED ALONG MILNER ROAD TO THE STOP STREET, TURN RIGHT INTO ST. JOHN'S ROAD TO THE ROBOT, THEN TURN LEFT INTO NORTH WEST EXPRESS WAY, PROCEED ALONG NORTH WEST EXPRESS WAY WHICH BECOMES BUFFALO STREET, TURN INTO EAST LONDON TAXI CITY RANK AND RETURN. E98 KHAYELITSHA - UMTATA _____. FROM THE TAXI RANK AT THE TREK GARAGE IN LANSDOWNE ROAD KHAYELITSHA, LEFT INTO MEW WAY, LEFT ONTO R300, ONTO N1, ALONG N1 TO BEAUFORT WEST, INTO DONKIN STREET, RIGHT INTO VOORTREKKER STREET, INTO R61, ALONG R61 TO ABERDEEN, LEFT ONTO R57 TO GRAAFF REINET, THEN ALONG THE R61 TO QUEENSTOWN, RIGHT INTO ROBERTSON ROAD, RIGHT INTO CALDERWOOD STREET TO TAXI RANK IN CALDERWOOD STREET QUEENSTOWN, INTO R61 TO TAXI RANK IN UMTATA AND RETURN ALONG THE SAME ROUTE. 060 KHAYELITSHA - MDANTSANE _____ FROM KHAYELITSHA LEFT INTO MEW WAY, LEFT ONTO R300, RIGHT ONTO N1 ALONG N1 TO BEAUFORT WEST RIGHT ONTO R61 TO ABERDEEN, RIGHT ONTO R63 TO KEISKAMMAHOEK, PROCEED ALONG R352 TO TANDALA, LEFT ONTO N2 TO KING WILLIAMS TOWN, RIGHT INTO WELLINGTON STREET TO TAXI RANK IN KING WILLIAMS TOWN, MDANTSANE AND RETURN THE SAME ROUTE. 061 KHAYELITSHA - MDANTSANE _____ FROM KHAYELITSHA LEFT INTO MEW WAY, RIGHT ONTO N2, PAST SOMERSET WEST, GRABOUW, CALEDON, SWELLENDAM, RIVERSDALE, GEORGE, KNYSNA, HUMANSDORP, PORT ELIZABETH, GRAHAMSTOWN TO FISH RIVER NEAR PEDDIE AND RAY TO KING WILLIAMS TOWN MDANTSANE AND RETURN THE SAME ROUTE. E97 KHAYELITSHA - MDANTSANE _____ FROM TAXI RANK AT THE TREK GARAGE IN KHAYELITSHA, INTO LANSDOWNE ROAD, LEFT INTO MEW WAY, RIGHT ONTO N2, ALONG N2 TO PORT ELIZABETH, INTO R72, ALONG R72 TO TAXI RANK IN MDANTSANE AND RETURN ALONG THE SAME ROUTE SUBJECT TO THE CONDITION THAT ON THE FORWARD JOURNEY NO PASSENGERS ARE PICKED -UP AFTER LEAVING KHAYELITSHA AND ON THE RETURN JOURNEY NO PASSENGERS ARE DROPPED-OFF BEFORE REACHING KHAYELITSHA. M51 KHAYELITSHA - MATATIELE _____ FROM TAXI RANK AT THE TREK GARAGE IN LANSDOWNE ROAD KHAYELITSHA, LEFT INTO MEW-WAY, LEFT ONTO R300, ONTO N1 ALONG N1 TO BEAUFORT WEST, INTO DONKIN STREET, RIGHT INTO VOORTREKKER STREET, INTO R61 TO ABERDEEN, LEFT ONTO R57 TO GRAAF REINET, LEFT ONTO N10 TO MIDDELBURG, LEFT ONTO R58 TO STEYNSBURG, MOLTENO, DORDRECHT, ELLIOT, INDWE, MACLAER, MOUNT FLETCHER STRAIGHT TO MATATIELE AND RETURN THE SAME ROUTE. E20 KHAYELITSHA - TSOLO _____ FROM TAXI RANK AT THE TREK GARAGE KHAYELITSHA, INTO LANSDOWNE ROAD, LEFT

INTO MEW WAY, LEFT ONTO N2, ALONG N2, LEFT ONTO R300 TOWARDS N1, ONTO N1, ALONG N1 TO RICHMOND, RIGHT ONTO R398, ALONG R398 TO MIDDELBURG, ONTO R56, ALONG R56 TO INDWE, RIGHT ONTO R396, ALONG R396 TO TAXI RANK AT TSOLO AND RETURN ALONG THE SAME ROUTE. F61 KHAYELITSHA - TELLE BRIDGE _____ FROM TAXI RANK AT TREK GARAGE IN LANSDOWNE ROAD KHAYELITSHA, LEFT INTO MEW WAY, LEFT ONTO N2, ALONG N2 TO R300, ONTO R300 TO N1, ONTO N1 TO COLESBERG, RIGHT ONTO R58 TO LADY GREY, RIGHT ONTO R393 TO STERKSPRUIT ONTO PALMIET AΤ TELLE BRIDGE AND RETURN ALONG THE SAME ROUTE. KHAYELITSHA - EAST LONDON _____ FROM KHAYELITSHA, LEFT ONTO R300, ONTO N1, ALONG N1, TO BEAUFORT WEST, RIGHT INTO R61 TOWARDS GRAAF REINET, PEASTON, THROUGH JANSENVILLE, SOMERSET, BISHO, MDANTSANE, EAST LONDON AND RETURN THE SAME ROUTE. KHAYELITSHA - JOHNANNESBURG _____ FROM KHAYELITSHA INTO MEW WAY, RIGHT INTO N2 LEFT TO R300 ONTO N1 ALONG Ν1 TO LAINGSBURG, BEAUFORT WEST STRAIGHT INTO N1, THREE SISTER, TURN LEFT N12 VICTORIA WEST BRITSTOWN, HOPE TOWN, BLOEMHOF, KIMBERLEY, WARRENTON, HOPSTAD, VENTERSDORP, POTCHEFSTROOM, JOHANNESBURG AND RETURN. OP.8248195. (2) SIXHASO NGAKEVA SHORTY NS ID NO 5612125514080. (3) DISTRICT: WYNBERG. POSTAL ADDRESS: NO.6 SINAGOGO STREET, ILITHA PARK, KHAYELITSHA, 7784 C/O CODETA - KHAYELITSHA CODETA KUWAIT RANK; SOLOMON, TSHUKU AVE; TRUST FUND OFFICE, SITE C; KHAYELITSHA, 7784. (4) ADDITIONAL AUTHORITY, PERMIT NO. 1788173/1 FROM SIXHASO NGAKEVA SHORTY NS (14 X PASSENGERS, DISTRICT: WYNBERG). (5) 1 X 14 PASSENGERS. (6) THE CONVEYANCE OF TAXI PASSENGERS. (7) AUTHORITY: Permit No. 1788173/1 C94 KHAYALITSHA - MITCHELL'S PLAIN _____ FROM TAXI RANK IN KHAYALITSHA, LEFT INTO SPINE ROAD , RIGHT INTO SWARTKLIP ROAD, INTO LUZUKO AND DRIFTSAND, INTO SWARTKLIP ROAD, RIGHT INTO IMPERIAL ROAD TO TOWN CENTRE MITCHELL'S PLAIN ANDRETURN ALONG THE SAME ROUTE. ADDITIONAL AUTHORITY _____ L80 KHAYELITSHA - WILLOWVALE _____ FROM TAXI RANK AT THE TREK GARAGE IN LANSDOWNE ROAD KHAYELITSHA, LEFT INTO MEW WAY, LEFT ONTO R300, ONTO N1 ALONG N1 TO BEAUFORT WEST, INTO DONKIN STREET, RIGHT INTO VOORTREKKER STREET, INTO R61, ALONG R61 TO ABERDEEN, LEFT ONTO R57 TO GRAAFF REINET, THEN ALONG THE R61 TO QUEENSTOWN, COFIMVABA, TSOMO, NGQAMAKHWE, BUTTERWORTH, IDUTYWA STRAIGHT TO WILLOWVALE AND RETURN. 537 KHAYELITSHA - EAST LONDON _____ FROM THE TREK GARAGE IN LANSDOWNE ROAD KHAYELITSHA, LEFT INTO MEW WAY, LEFT

ONTO N2, LEFT ONTO R300, ONTO N1, ALONG N1 UNTIL BEAUFORT WEST, RIGHT TNTO R61, ALONG R61 TOWARDS GRAAFF REINETTE, TURN RIGHT TO PORT ELIZABETH, THROUGH JANSENVILLE, SOMERSET EAST, ADELAIDE, FORT BEAUFORT, MADALA, ALICE, KING WILLIAMS TOWN TO EAST LONDON AND RETURN ALONG THE SAME ROUTE. C38 KHAYELITSHA - QUEENSTOWN _____ FROM THE TAXI RANK AT THE TREK GARAGE IN LANSDOWNE ROAD KHAYELITSHA, LEFT INTO MEW WAY, LEFT ONTO R300, ONTO N1, ALONG N1 TO BEAUFORT WEST, INTO DONKIN STREET, RIGHT INTO VOORTREKKER STREET, INTO R61, ALONG R61 TO ABERDEEN, LEFT ONTO R57 TO GRAAFF REINET, THEN ALONG THE R61 TO QUEENSTOWN, RIGHT INTO ROBERTSON ROAD, RIGHT INTO CALDERWOOD STREET TO TAXI RANK IN CALDERWOOD STREET QUEENSTOWN AND RETURN ALONG THE SAME ROUTE. F55 KHAYELITSHA - KING WILLIAMSTOWN _____ FROM TAXI RANK AT THE TREK GARAGE IN KHAYELITSHA, INTO LANSDOWNE ROAD, LEFT INTO MEW WAY, RIGHT ONTO N2, ALONG N2 TO KING WILLIAMSTOWN AND RETURN ALONG THE SAME ROUTE. L79 KHAYELITSHA - LADY FRERE ------FROM TAXI RANK AT THE TREK GARAGE IN LANSDOWNE ROAD KHAYELITSHA, LEFT INTO MEW WAY, LEFT ONTO R300, ONTO N1 ALONG N1 TO BEAUFORT WEST INTO DONKIN STREET, RIGHT INTO VOORTREKKER STREET, INTO R61, ALONG R61 TO ABERDEEN, LEFT ONTO R57 TO GRAAF REINET, THEN ALONG THE R61 TO QUEENSTOWN, STRAIGHT TO LADY FRERE AND RETURN THE SAME ROUTE. E9 KHAYELITSHA - EAST LONDON _____ FROM TAXI RANK AT THE TREK GARAGE IN KHAYELITSHA, INTO LANSDOWNE ROAD, LEFT INTO MEW WAY, RIGHT ONTO N2, ALONG N2 TO KING WILLIAMSTOWN, ALONG N2 TO THE AMALINDA OFF-RAMP IN EAST LONDON, PROCEED ALONG THE OFF-RAMP TO THE STOP STREET, TURN RIGHT INTO VOORTREKKER ROAD AND PROCEED ALONG VOORTREKKER ROAD WHICH BECOMES AMALINDA MAIN ROAD TO THE FRERE HOSPITAL, TURN RIGHT INTO LENNOX ROAD AND PROCEED TO THE 4 WAY STOP AT THE ORIENTAL PLAZA, PROCEED ALONG MILNER ROAD TO THE STOP STREET, TURN RIGHT INTO ST. JOHN'S ROAD TO THE ROBOT, THEN TURN LEFT INTO NORTH WEST EXPRESS WAY, PROCEED ALONG NORTH WEST EXPRESS WAY WHICH BECOMES BUFFALO STREET, TURN INTO EAST LONDON TAXI CITY RANK AND RETURN. E98 KHAYELITSHA - UMTATA FROM THE TAXI RANK AT THE TREK GARAGE IN LANSDOWNE ROAD KHAYELITSHA, LEFT INTO MEW WAY, LEFT ONTO R300, ONTO N1, ALONG N1 TO BEAUFORT WEST, INTO DONKIN STREET, RIGHT INTO VOORTREKKER STREET, INTO R61, ALONG R61 TO ABERDEEN, LEFT ONTO R57 TO GRAAFF REINET, THEN ALONG THE R61 TO QUEENSTOWN, RIGHT INTO ROBERTSON ROAD, RIGHT INTO CALDERWOOD STREET TO TAXI RANK IN CALDERWOOD STREET QUEENSTOWN, INTO R61 TO TAXI RANK IN UMTATA AND RETURN ALONG THE SAME ROUTE. 060 KHAYELITSHA - MDANTSANE _____

FROM KHAYELITSHA LEFT INTO MEW WAY, LEFT ONTO R300, RIGHT ONTO N1 ALONG Ν1 TO BEAUFORT WEST RIGHT ONTO R61 TO ABERDEEN, RIGHT ONTO R63 TO KEISKAMMAHOEK, PROCEED ALONG R352 TO TANDALA, LEFT ONTO N2 TO KING WILLIAMS TOWN, RIGHT INTO WELLINGTON STREET TO TAXI RANK IN KING WILLIAMS TOWN, MDANTSANE AND RETURN THE SAME ROUTE. 061 KHAYELITSHA - MDANTSANE _____ FROM KHAYELITSHA LEFT INTO MEW WAY, RIGHT ONTO N2, PAST SOMERSET WEST, GRABOUW, CALEDON, SWELLENDAM, RIVERSDALE, GEORGE, KNYSNA, HUMANSDORP, PORT ELIZABETH, GRAHAMSTOWN TO FISH RIVER NEAR PEDDIE AND RAY TO KING WILLIAMS TOWN MDANTSANE AND RETURN THE SAME ROUTE. E97 KHAYELITSHA - MDANTSANE _____ FROM TAXI RANK AT THE TREK GARAGE IN KHAYELITSHA, INTO LANSDOWNE ROAD, LEFT INTO MEW WAY, RIGHT ONTO N2, ALONG N2 TO PORT ELIZABETH, INTO R72, ALONG R72 TO TAXI RANK IN MDANTSANE AND RETURN ALONG THE SAME ROUTE SUBJECT TO THE CONDITION THAT ON THE FORWARD JOURNEY NO PASSENGERS ARE PICKED -UP AFTER LEAVING KHAYELITSHA AND ON THE RETURN JOURNEY NO PASSENGERS ARE DROPPED-OFF BEFORE REACHING KHAYELITSHA. M51 KHAYELITSHA - MATATIELE ------FROM TAXI RANK AT THE TREK GARAGE IN LANSDOWNE ROAD KHAYELITSHA, LEFT TNTO MEW-WAY, LEFT ONTO R300, ONTO N1 ALONG N1 TO BEAUFORT WEST, INTO DONKIN STREET, RIGHT INTO VOORTREKKER STREET, INTO R61 TO ABERDEEN, LEFT ONTO R57 TO GRAAF REINET, LEFT ONTO N10 TO MIDDELBURG, LEFT ONTO R58 TO STEYNSBURG, MOLTENO, DORDRECHT, ELLIOT, INDWE, MACLAER, MOUNT FLETCHER STRAIGHT TO MATATIELE AND RETURN THE SAME ROUTE. E20 KHAYELITSHA - TSOLO _____ FROM TAXI RANK AT THE TREK GARAGE KHAYELITSHA, INTO LANSDOWNE ROAD, LEFT INTO MEW WAY, LEFT ONTO N2, ALONG N2, LEFT ONTO R300 TOWARDS N1, ONTO N1, ALONG N1 TO RICHMOND, RIGHT ONTO R398, ALONG R398 TO MIDDELBURG, ONTO R56. ALONG R56 TO INDWE, RIGHT ONTO R396, ALONG R396 TO TAXI RANK AT TSOLO AND RETURN ALONG THE SAME ROUTE. F61 KHAYELITSHA - TELLE BRIDGE _____ FROM TAXI RANK AT TREK GARAGE IN LANSDOWNE ROAD KHAYELITSHA, LEFT INTO MEW WAY, LEFT ONTO N2, ALONG N2 TO R300, ONTO R300 TO N1, ONTO N1 TO COLESBERG, RIGHT ONTO R58 TO LADY GREY, RIGHT ONTO R393 TO STERKSPRUIT ONTO PALMIET ΑТ TELLE BRIDGE AND RETURN ALONG THE SAME ROUTE. KHAYELITSHA - EAST LONDON FROM KHAYELITSHA, LEFT ONTO R300, ONTO N1, ALONG N1, TO BEAUFORT WEST, RIGHT INTO R61 TOWARDS GRAAF REINET, PEASTON, THROUGH JANSENVILLE, SOMERSET, BISHO, MDANTSANE, EAST LONDON AND RETURN THE SAME ROUTE. KHAYELITSHA - JOHNANNESBURG _____

FROM KHAYELITSHA INTO MEW WAY, RIGHT INTO N2 LEFT TO R300 ONTO N1 ALONG Ν1 TO LAINGSBURG, BEAUFORT WEST STRAIGHT INTO N1, THREE SISTER, TURN LEFT N12 VICTORIA WEST BRITSTOWN, HOPE TOWN, BLOEMHOF, KIMBERLEY, WARRENTON, HOPSTAD, VENTERSDORP, POTCHEFSTROOM, JOHANNESBURG AND RETURN. OP.8248197. (2) MNCENGWA MNCEDISI WILLIAM MW ID NO 6211045772081. (3) DISTRICT: WYNBERG. POSTAL ADDRESS: M725 SITE B, KHAYELITSHA, 7784 C/O CODETA - KHAYELITSHA CODETA KUWAIT RANK; SOLOMON, TSHUKU AVE; TRUST FUND OFFICE, SITE C; KHAYELITSHA, 7784. (4) ADDITIONAL AUTHORITY, PERMIT NO. 1796308/0 FROM MNCENGWA MNCEDISI WILLIAM MW (15 X PASSENGERS, DISTRICT: WYNBERG). (5) 1 X 15 PASSENGERS. (6) THE CONVEYANCE OF TAXI PASSENGERS. (7) AUTHORITY: Permit No. 1796308/0 C94 KHAYELITSHA-MITCHELL'S PLAIN _____ FROM TAXI RANK IN KHAYELITSHA, LEFT INTO SPINE ROAD, RIGHT INTO SWARTKLIP ROAD, INTO LUZUKO AND DRIFTSAND, INTO SWARTKLIP ROAD, RIGHT INTO IMPERIAL ROAD TO TOWN CENTRE MITCHELLS PLAIN AND RETURN ALONG THE SAME ROUTE. E47 KUWAIT KHAYELITSHA - MITCHELL'S PLAIN _____ FROM THE TAXI RANK IN KUWAIT KHAYELITSHA, RIGHT INTO SOLOMON TSHUKU DRIVE, RIGHT INTO LASNSDOWNE ROAD, RIGHT INTO MEW WAY, RIGHT INTO SPINE ROAD, RIGHT INTO A Z BERMAN ROAD, LEFT INTO IMPERIAL ROAD, LEFT INTO 1ST AVE, LEFT INTO TAXI RANK AT MITCHELLS PLAIN AND RETURN ALONG THE SAME ROUTE. E48 KUWAIT KHAYELITSHA-MITCHELL'S PLAIN _____ FROM THE TAXI RANK IN KUWAIT KHAYELITSHA, RIGHT INTO SOLOMON TSHUKU DRIVE, LEFT INTO LASNSDOWNE ROAD, LEFT INTO SWARTKLIP ROAD, RIGHT INTO HIGHLANDS ROAD, LEFT INTO A Z BERMAN ROAD, RIGHT INTO IMPERIAL ROAD, LEFT INTO 1ST AVE, LEFT INTO TAXI RANK AT MITCHELLS PLAIN AND RETURN ALONG THE SAME ROUTE. E49 SITE B KHAYELITSHA-MITCHELL'S PLAIN _____ FROM TAXI RANK AT SANLAM CENTRE SITE B KHAYELITSHA, LEFT INTO SULANI DRIVE, RIGHT INTO BONGA DRIVE, LEFT INTO PAMA ROAD, LEFT INTO MONGEZI TREET, LEFTINTO BONGA DRIVE, RIGHT INTO SPINE ROAD, RIGHT INTO SWARTKLIP ROAD, LEFT INTO IMPERIAL ROAD, LEFT INTO 1ST AVE, RIGHT INTO 4TH AVE, LEFT INTO TAXI RANK AT MITCHELLS PLAIN AND RETURN ALONG THE SAME ROUTE. E50 MACASSAR KHAYELITSHA-MITCHELLS PLAIN _____ FROM TAXI RANK AT NUWAYS MACASSAR KHAYELITSHA, RIGHT INTO FUKUTHA STRAAT, RIGHT INTO WALTER SISULU ROAD, LEFT INTO STEVE BIKO ROAD, RIGHT INTO SWARTKLIP ROAD, LEFT INTO KATDORING STREET, INTO 1ST AVE, LEFT INTO 4TH AVE, LEFT INTO TAXI RANK AT MITCHELLS PLAIN AND RETURN ALONG THE SAME ROUTE. E51 TOWN TWO KHAYELITSHA-MITCHELL'S PLAIN FROM TAXI RANK IN TOWN TWO KHAYELITSHA, RIGHT INTO LANSDOWNE ROAD, LEFT INTO SPINE ROAD, RIGHT INTO 1ST AVE, LEFT INTO NABOOM ROAD MITCHELLS PLAIN AND RETURN ALONG THE SAME ROUTE. E52 LUZUKO RANK KHAYELITSHA-MITCHELL'S PLAIN

_____ FROM THE LUZUKO TAXI RANK KHAYELITSHA, RIGHT INTO SWARTKLIP ROAD, LEFT TNTO SHERFIELD ROAD, INTO A Z BERMAN ROAD, RIGHT INTO 8TH AVE, LEFT INTO 1ST AVE, RIGHT INTO NABOOM ROAD MITCHELLS PLAIN AND RETURN ALONG THE SAME ROUTE. E53 HARARE KHAYELITSHA-MITCHELL'S PLAIN _____ FROM TAXI RANK AT HARARE KHAYELITSHA, LEFT INTO NCUMO ROAD, LEFT INTO NTLAZANE ROAD, LEFT INTO NCUMO ROAD, RIGHT INTO BUKWAYO STREET, LEFT INTO STEVE BIKO ROAD, RIGHT INTO MEW WAY, LEFT INTO SPINE ROAD, RIGHT INTO 1ST AVE, LEFT INTO NABOOM ROAD MITCHELLS PLAIN AND RETURN ALONG THE SAME ROUTE. E54 MAKAYA KHAYELITSHA-MITCHELLS PLAIN FROM TAXI RANK AT MAKAYA KHAYELITSHA, RIGHT INTO OSCAR MPETA ROAD, RIGHT INTO JOE GQABI STREET, RIGHT INTO GOVAN MBEKI STREET, LEFT INTO OSCAR MPETA ROAD, RIGHT INTO THAMBO ROAD, LEFT INTO BATANDWA NDONDO ROAD, RIGHT INTO WALTER SISULU ROAD, LEFT INTO SPINE ROAD, RIGHT INTO 1ST AVE, LEFT INTO NABOOM ROAD MITCHELLS PLAIN AND RETURN ALONG THE SAME ROUTE. ADDITIONAL AUTHORITY _____ L80 KHAYELITSHA - WILLOWVALE ------FROM TAXI RANK AT THE TREK GARAGE IN LANSDOWNE ROAD KHAYELITSHA, LEFT TNTO MEW WAY, LEFT ONTO R300, ONTO N1 ALONG N1 TO BEAUFORT WEST, INTO DONKIN STREET, RIGHT INTO VOORTREKKER STREET, INTO R61, ALONG R61 TO ABERDEEN, LEFT ONTO R57 TO GRAAFF REINET, THEN ALONG THE R61 TO QUEENSTOWN, COFIMVABA, TSOMO, NGQAMAKHWE, BUTTERWORTH, IDUTYWA STRAIGHT TO WILLOWVALE AND RETURN. 537 KHAYELITSHA - EAST LONDON _____ FROM THE TREK GARAGE IN LANSDOWNE ROAD KHAYELITSHA, LEFT INTO MEW WAY, LEFT ONTO N2, LEFT ONTO R300, ONTO N1, ALONG N1 UNTIL BEAUFORT WEST, RIGHT INTO R61, ALONG R61 TOWARDS GRAAFF REINETTE, TURN RIGHT TO PORT ELIZABETH, THROUGH JANSENVILLE, SOMERSET EAST, ADELAIDE, FORT BEAUFORT, MADALA, ALICE, KING WILLIAMS TOWN TO EAST LONDON AND RETURN ALONG THE SAME ROUTE. C38 KHAYELITSHA - QUEENSTOWN _____ FROM THE TAXI RANK AT THE TREK GARAGE IN LANSDOWNE ROAD KHAYELITSHA, LEFT INTO MEW WAY, LEFT ONTO R300, ONTO N1, ALONG N1 TO BEAUFORT WEST, INTO DONKIN STREET, RIGHT INTO VOORTREKKER STREET, INTO R61, ALONG R61 TO ABERDEEN, LEFT ONTO R57 TO GRAAFF REINET, THEN ALONG THE R61 TO QUEENSTOWN, RIGHT INTO ROBERTSON ROAD, RIGHT INTO CALDERWOOD STREET TO TAXI RANK IN CALDERWOOD STREET OUEENSTOWN AND RETURN ALONG THE SAME ROUTE. F55 KHAYELITSHA - KING WILLIAMSTOWN _____ FROM TAXI RANK AT THE TREK GARAGE IN KHAYELITSHA, INTO LANSDOWNE ROAD, LEFT INTO MEW WAY, RIGHT ONTO N2, ALONG N2 TO KING WILLIAMSTOWN AND RETURN ALONG

608 No. 35484

THE SAME ROUTE. L79 KHAYELITSHA - LADY FRERE FROM TAXI RANK AT THE TREK GARAGE IN LANSDOWNE ROAD KHAYELITSHA, LEFT INTO MEW WAY, LEFT ONTO R300, ONTO N1 ALONG N1 TO BEAUFORT WEST INTO DONKIN STREET, RIGHT INTO VOORTREKKER STREET, INTO R61, ALONG R61 TO ABERDEEN, LEFT ONTO R57 TO GRAAF REINET, THEN ALONG THE R61 TO QUEENSTOWN, STRAIGHT TO LADY FRERE AND RETURN THE SAME ROUTE. E9 KHAYELITSHA - EAST LONDON _____ FROM TAXI RANK AT THE TREK GARAGE IN KHAYELITSHA, INTO LANSDOWNE ROAD, LEFT INTO MEW WAY, RIGHT ONTO N2, ALONG N2 TO KING WILLIAMSTOWN, ALONG N2 TO THE AMALINDA OFF-RAMP IN EAST LONDON, PROCEED ALONG THE OFF-RAMP TO THE STOP STREET, TURN RIGHT INTO VOORTREKKER ROAD AND PROCEED ALONG VOORTREKKER ROAD WHICH BECOMES AMALINDA MAIN ROAD TO THE FRERE HOSPITAL, TURN RIGHT INTO LENNOX ROAD AND PROCEED TO THE 4 WAY STOP AT THE ORIENTAL PLAZA, PROCEED ALONG MILNER ROAD TO THE STOP STREET, TURN RIGHT INTO ST. JOHN'S ROAD TO THE ROBOT, THEN TURN LEFT INTO NORTH WEST EXPRESS WAY, PROCEED ALONG NORTH WEST EXPRESS WAY WHICH BECOMES BUFFALO STREET, TURN INTO EAST LONDON TAXI CITY RANK AND RETURN. E98 KHAYELITSHA - UMTATA _____ FROM THE TAXI RANK AT THE TREK GARAGE IN LANSDOWNE ROAD KHAYELITSHA, LEFT INTO MEW WAY, LEFT ONTO R300, ONTO N1, ALONG N1 TO BEAUFORT WEST, INTO DONKIN STREET, RIGHT INTO VOORTREKKER STREET, INTO R61, ALONG R61 TO ABERDEEN, LEFT ONTO R57 TO GRAAFF REINET, THEN ALONG THE R61 TO QUEENSTOWN, RIGHT INTO ROBERTSON ROAD, RIGHT INTO CALDERWOOD STREET TO TAXI RANK IN CALDERWOOD STREET QUEENSTOWN, INTO R61 TO TAXI RANK IN UMTATA AND RETURN ALONG THE SAME ROUTE. 060 KHAYELITSHA - MDANTSANE _____ FROM KHAYELITSHA LEFT INTO MEW WAY, LEFT ONTO R300, RIGHT ONTO N1 ALONG N1 TO BEAUFORT WEST RIGHT ONTO R61 TO ABERDEEN, RIGHT ONTO R63 TO KEISKAMMAHOEK, PROCEED ALONG R352 TO TANDALA, LEFT ONTO N2 TO KING WILLIAMS TOWN, RIGHT INTO WELLINGTON STREET TO TAXI RANK IN KING WILLIAMS TOWN, MDANTSANE AND RETURN THE SAME ROUTE. 061 KHAYELITSHA - MDANTSANE _____ FROM KHAYELITSHA LEFT INTO MEW WAY, RIGHT ONTO N2, PAST SOMERSET WEST, GRABOUW, CALEDON, SWELLENDAM, RIVERSDALE, GEORGE, KNYSNA, HUMANSDORP, PORT ELIZABETH, GRAHAMSTOWN TO FISH RIVER NEAR PEDDIE AND RAY TO KING WILLIAMS TOWN MDANTSANE AND RETURN THE SAME ROUTE. E97 KHAYELITSHA - MDANTSANE FROM TAXI RANK AT THE TREK GARAGE IN KHAYELITSHA, INTO LANSDOWNE ROAD, LEFT INTO MEW WAY, RIGHT ONTO N2, ALONG N2 TO PORT ELIZABETH, INTO R72, ALONG R72 TO TAXI RANK IN MDANTSANE AND RETURN ALONG THE SAME ROUTE SUBJECT TO THE CONDITION THAT ON THE FORWARD JOURNEY NO PASSENGERS ARE PICKED -UP

AFTER LEAVING KHAYELITSHA AND ON THE RETURN JOURNEY NO PASSENGERS ARE DROPPED-OFF BEFORE REACHING KHAYELITSHA. M51 KHAYELITSHA - MATATIELE _____ FROM TAXI RANK AT THE TREK GARAGE IN LANSDOWNE ROAD KHAYELITSHA, LEFT TNTO MEW-WAY, LEFT ONTO R300, ONTO N1 ALONG N1 TO BEAUFORT WEST, INTO DONKIN STREET, RIGHT INTO VOORTREKKER STREET, INTO R61 TO ABERDEEN, LEFT ONTO R57 TO GRAAF REINET, LEFT ONTO N10 TO MIDDELBURG, LEFT ONTO R58 TO STEYNSBURG, MOLTENO, DORDRECHT, ELLIOT, INDWE, MACLAER, MOUNT FLETCHER STRAIGHT TO MATATIELE AND RETURN THE SAME ROUTE. E20 KHAYELITSHA - TSOLO ------FROM TAXI RANK AT THE TREK GARAGE KHAYELITSHA, INTO LANSDOWNE ROAD, LEFT INTO MEW WAY, LEFT ONTO N2, ALONG N2, LEFT ONTO R300 TOWARDS N1, ONTO N1, ALONG N1 TO RICHMOND, RIGHT ONTO R398, ALONG R398 TO MIDDELBURG, ONTO R56, ALONG R56 TO INDWE, RIGHT ONTO R396, ALONG R396 TO TAXI RANK AT TSOLO AND RETURN ALONG THE SAME ROUTE. F61 KHAYELITSHA - TELLE BRIDGE ------FROM TAXI RANK AT TREK GARAGE IN LANSDOWNE ROAD KHAYELITSHA, LEFT INTO MEW WAY, LEFT ONTO N2, ALONG N2 TO R300, ONTO R300 TO N1, ONTO N1 TO COLESBERG, RIGHT ONTO R58 TO LADY GREY, RIGHT ONTO R393 TO STERKSPRUIT ONTO PALMIET AΤ TELLE BRIDGE AND RETURN ALONG THE SAME ROUTE. KHAYELITSHA - EAST LONDON _____ FROM KHAYELITSHA, LEFT ONTO R300, ONTO N1, ALONG N1, TO BEAUFORT WEST, RIGHT INTO R61 TOWARDS GRAAF REINET, PEASTON, THROUGH JANSENVILLE, SOMERSET, BISHO, MDANTSANE, EAST LONDON AND RETURN THE SAME ROUTE. KHAYELITSHA - JOHNANNESBURG _____ FROM KHAYELITSHA INTO MEW WAY, RIGHT INTO N2 LEFT TO R300 ONTO N1 ALONG N1 TO LAINGSBURG, BEAUFORT WEST STRAIGHT INTO N1, THREE SISTER, TURN LEFT N12 VICTORIA WEST BRITSTOWN, HOPE TOWN, BLOEMHOF, KIMBERLEY, WARRENTON, HOPSTAD, VENTERSDORP, POTCHEFSTROOM, JOHANNESBURG AND RETURN. OP.8248198. (2) NONDALA NOKUTHULA VICTORIA NV ID NO 7402160766086. (3) DISTRICT: WYNBERG. POSTAL ADDRESS: 2937 VILLAGE 4, BROWNS FARM, PHILLIPI, 7785 C/O CODETA - KHAYELITSHA CODETA KUWAIT RANK; SOLOMON, TSHUKU AVE; TRUST FUND OFFICE, SITE C; KHAYELITSHA, 7784. (4) ADDITIONAL AUTHORITY, PERMIT NO. 1781969/0 FROM NONDALA NOKUTHULA VICTORIA NV (13 X PASSENGERS, DISTRICT: WYNBERG). (5) 1 X 13 PASSENGERS. (6) THE CONVEYANCE OF TAXI PASSENGERS. (7) AUTHORITY: Permit No. 1781969/0 E47 KUWAIT KHAYELITSHA - MITCHELLS PLAIN _____ FROM THE TAXI RANK IN KUWAIT KHAYELITSHA, RIGHT INTO SOLOMON TSHUKU DRIVE, RIGHT INTO LASNSDOWNE ROAD, RIGHT INTO MEW WAY, RIGHT INTO SPINE ROAD, RIGHT INTO A Z BERMAN ROAD, LEFT INTO IMPERIAL ROAD, LEFT INTO 1ST AVE,

LEFT INTO TAXI RANK AT MITCHELLS PLAIN AND RETURN ALONG THE SAME ROUTE. E48 KUWAIT KHAYELITSHA - MITCHELLS PLAIN _____ FROM THE TAXI RANK IN KUWAIT KHAYELITSHA, RIGHT INTO SOLOMON TSHUKU DRIVE, LEFT INTO LASNSDOWNE ROAD, LEFT INTO SWARTKLIP ROAD, RIGHT INTO HIGHLANDS ROAD, LEFT INTO A Z BERMAN ROAD, RIGHT INTO IMPERIAL ROAD, LEFT INTO 1ST AVE, LEFT INTO TAXI RANK AT MITCHELLS PLAIN AND RETURN ALONG THE SAME ROUTE. E49 SITE B KHAYELITSHA - MITCHELLS PLAIN _____ FROM TAXI RANK AT SANLAM CENTRE SITE B KHAYELITSHA, LEFT INTO SULANI DRIVE, RIGHT INTO BONGA DRIVE, LEFT INTO PAMA ROAD, LEFT INTO MONGEZI TREET, LEFT INTO BONGA DRIVE, RIGHT INTO SPINE ROAD, RIGHT INTO SWARTKLIP ROAD, LEFT INTO IMPERIAL ROAD, LEFT INTO 1ST AVE, RIGHT INTO 4TH AVE, LEFT INTO TAXI RANK AT MITCHELLS PLAIN AND RETURN ALONG THE SAME ROUTE. E50 MACASSAR KHAYELITSHA - MITCHELLS PLAIN _____ FROM TAXI RANK AT NUWAYS MACASSAR KHAYELITSHA, RIGHT INTO FUKUTHA STRAAT, RIGHT INTO WALTER SISULU ROAD, LEFT INTO STEVE BIKO ROAD, RIGHT INTO SWARTKLIP ROAD, LEFT INTO KATDORING STREET, INTO 1ST AVE, LEFT INTO 4TH AVE, LEFT INTO TAXI RANK AT MITCHELLS PLAIN AND RETURN ALONG THE SAME ROUTE. E51 TOWN TWO KHAYELITSHA - MITCHELLS PLAIN _____ FROM TAXI RANK IN TOWN TWO KHAYELITSHA, RIGHT INTO LANSDOWNE ROAD, LEFT INTO SPINE ROAD, RIGHT INTO 1ST AVE, LEFT INTO NABOOM ROAD MITCHELLS PLAIN AND RETURN ALONG THE SAME ROUTE E52 LUZUKO RANK KHAYELITSHA - MITCHELLS PLAIN ______ FROM THE LUZUKO TAXI RANK KHAYELITSHA, RIGHT INTO SWARTKLIP ROAD, LEFT INTO SHERFIELD ROAD, INTO A Z BERMAN ROAD, RIGHT INTO 8TH AVE, LEFT INTO 1ST AVE, RIGHT INTO NABOOM ROAD MITCHELLS PLAIN AND RETURN ALONG THE SAME ROUTE. E53 HARARE KHAYELITSHA - MITCHELLS PLAIN _____ FROM TAXI RANK AT HARARE KHAYELITSHA, LEFT INTO NCUMO ROAD, LEFT INTO NTLAZANE ROAD, LEFT INTO NCUMO ROAD, RIGHT INTO BUKWAYO STREET, LEFT INTO STEVE BIKO ROAD, RIGHT INTO MEW WAY, LEFT INTO SPINE ROAD, RIGHT INTO 1ST AVE, LEFT INTO NABOOM ROAD MITCHELLS PLAIN AND RETURN ALONG THE SAME ROUTE. E54 MAKAYA KHAYELITSHA - MITCHELLS PLAIN _____ FROM TAXI RANK AT MAKAYA KHAYELITSHA, RIGHT INTO OSCAR MPETA ROAD, RIGHT INTO JOE GQABI STREET, RIGHT INTO GOVAN MBEKI STREET, LEFT INTO OSCAR MPETA ROAD, RIGHT INTO THAMBO ROAD, LEFT INTO BATANDWA NDONDO ROAD, RIGHT INTO WALTER SISULU ROAD, LEFT INTO SPINE ROAD, RIGHT INTO 1ST AVE, LEFT INTO NABOOM ROAD MITCHELLS PLAIN AND RETURN ALONG THE SAME ROUTE. ADDITIONAL AUTHORITY _____ L80 KHAYELITSHA - WILLOWVALE _____

FROM TAXI RANK AT THE TREK GARAGE IN LANSDOWNE ROAD KHAYELITSHA, LEFT TNTO MEW WAY, LEFT ONTO R300, ONTO N1 ALONG N1 TO BEAUFORT WEST, INTO DONKIN STREET, RIGHT INTO VOORTREKKER STREET, INTO R61, ALONG R61 TO ABERDEEN, LEFT ONTO R57 TO GRAAFF REINET, THEN ALONG THE R61 TO QUEENSTOWN, COFIMVABA, TSOMO, NGQAMAKHWE, BUTTERWORTH, IDUTYWA STRAIGHT TO WILLOWVALE AND RETURN. 537 KHAYELITSHA - EAST LONDON _____ FROM THE TREK GARAGE IN LANSDOWNE ROAD KHAYELITSHA, LEFT INTO MEW WAY, LEFT ONTO N2, LEFT ONTO R300, ONTO N1, ALONG N1 UNTIL BEAUFORT WEST, RIGHT INTO R61, ALONG R61 TOWARDS GRAAFF REINETTE, TURN RIGHT TO PORT ELIZABETH, THROUGH JANSENVILLE, SOMERSET EAST, ADELAIDE, FORT BEAUFORT, MADALA, ALTCE. KING WILLIAMS TOWN TO EAST LONDON AND RETURN ALONG THE SAME ROUTE. C38 KHAYELITSHA - OUEENSTOWN ------FROM THE TAXI RANK AT THE TREK GARAGE IN LANSDOWNE ROAD KHAYELITSHA, LEFT INTO MEW WAY, LEFT ONTO R300, ONTO N1, ALONG N1 TO BEAUFORT WEST, INTO DONKIN STREET, RIGHT INTO VOORTREKKER STREET, INTO R61, ALONG R61 TO ABERDEEN, LEFT ONTO R57 TO GRAAFF REINET, THEN ALONG THE R61 TO QUEENSTOWN, RIGHT INTO ROBERTSON ROAD, RIGHT INTO CALDERWOOD STREET TO TAXI RANK IN CALDERWOOD STREET OUEENSTOWN AND RETURN ALONG THE SAME ROUTE. F55 KHAYELITSHA - KING WILLIAMSTOWN _____ FROM TAXI RANK AT THE TREK GARAGE IN KHAYELITSHA, INTO LANSDOWNE ROAD, LEFT INTO MEW WAY, RIGHT ONTO N2, ALONG N2 TO KING WILLIAMSTOWN AND RETURN ALONG THE SAME ROUTE. L79 KHAYELITSHA - LADY FRERE FROM TAXI RANK AT THE TREK GARAGE IN LANSDOWNE ROAD KHAYELITSHA, LEFT INTO MEW WAY, LEFT ONTO R300, ONTO N1 ALONG N1 TO BEAUFORT WEST INTO DONKIN STREET, RIGHT INTO VOORTREKKER STREET, INTO R61, ALONG R61 TO ABERDEEN, LEFT ONTO R57 TO GRAAF REINET, THEN ALONG THE R61 TO QUEENSTOWN, STRAIGHT TO LADY FRERE AND RETURN THE SAME ROUTE. E9 KHAYELITSHA - EAST LONDON _____ FROM TAXI RANK AT THE TREK GARAGE IN KHAYELITSHA, INTO LANSDOWNE ROAD, LEFT INTO MEW WAY, RIGHT ONTO N2, ALONG N2 TO KING WILLIAMSTOWN, ALONG N2 TO THE AMALINDA OFF-RAMP IN EAST LONDON, PROCEED ALONG THE OFF-RAMP TO THE STOP STREET, TURN RIGHT INTO VOORTREKKER ROAD AND PROCEED ALONG VOORTREKKER ROAD WHICH BECOMES AMALINDA MAIN ROAD TO THE FRERE HOSPITAL, TURN RIGHT INTO LENNOX ROAD AND PROCEED TO THE 4 WAY STOP AT THE ORIENTAL PLAZA, PROCEED ALONG MILNER ROAD TO THE STOP STREET, TURN RIGHT INTO ST. JOHN'S ROAD TO THE ROBOT, THEN TURN LEFT INTO NORTH WEST EXPRESS WAY, PROCEED ALONG NORTH WEST EXPRESS WAY WHICH BECOMES BUFFALO STREET, TURN INTO EAST LONDON TAXI CITY RANK AND RETURN.

MEW

E98 KHAYELITSHA - UMTATA _____ FROM THE TAXI RANK AT THE TREK GARAGE IN LANSDOWNE ROAD KHAYELITSHA, LEFT INTO MEW WAY, LEFT ONTO R300, ONTO N1, ALONG N1 TO BEAUFORT WEST, INTO DONKIN STREET, RIGHT INTO VOORTREKKER STREET, INTO R61, ALONG R61 TO ABERDEEN, LEFT ONTO R57 TO GRAAFF REINET, THEN ALONG THE R61 TO QUEENSTOWN, RIGHT INTO ROBERTSON ROAD, RIGHT INTO CALDERWOOD STREET TO TAXI RANK IN CALDERWOOD STREET QUEENSTOWN, INTO R61 TO TAXI RANK IN UMTATA AND RETURN ALONG THE SAME ROUTE. 060 KHAYELITSHA - MDANTSANE -------FROM KHAYELITSHA LEFT INTO MEW WAY, LEFT ONTO R300, RIGHT ONTO N1 ALONG Ν1 TO BEAUFORT WEST RIGHT ONTO R61 TO ABERDEEN, RIGHT ONTO R63 TO KEISKAMMAHOEK, PROCEED ALONG R352 TO TANDALA, LEFT ONTO N2 TO KING WILLIAMS TOWN, RIGHT INTO WELLINGTON STREET TO TAXI RANK IN KING WILLIAMS TOWN, MDANTSANE AND RETURN THE SAME ROUTE. 061 KHAYELITSHA - MDANTSANE _____ FROM KHAYELITSHA LEFT INTO MEW WAY, RIGHT ONTO N2, PAST SOMERSET WEST, GRABOUW, CALEDON, SWELLENDAM, RIVERSDALE, GEORGE, KNYSNA, HUMANSDORP, PORT ELIZABETH, GRAHAMSTOWN TO FISH RIVER NEAR PEDDIE AND RAY TO KING WILLIAMS TOWN MDANTSANE AND RETURN THE SAME ROUTE. E97 KHAYELITSHA - MDANTSANE _____ FROM TAXI RANK AT THE TREK GARAGE IN KHAYELITSHA, INTO LANSDOWNE ROAD, LEFT INTO MEW WAY, RIGHT ONTO N2, ALONG N2 TO PORT ELIZABETH, INTO R72, ALONG R72 TO TAXI RANK IN MDANTSANE AND RETURN ALONG THE SAME ROUTE SUBJECT TO THE CONDITION THAT ON THE FORWARD JOURNEY NO PASSENGERS ARE PICKED -UP AFTER LEAVING KHAYELITSHA AND ON THE RETURN JOURNEY NO PASSENGERS ARE DROPPED-OFF BEFORE REACHING KHAYELITSHA. M51 KHAYELITSHA - MATATIELE _____ FROM TAXI RANK AT THE TREK GARAGE IN LANSDOWNE ROAD KHAYELITSHA, LEFT TNTO MEW-WAY, LEFT ONTO R300, ONTO N1 ALONG N1 TO BEAUFORT WEST, INTO DONKIN STREET, RIGHT INTO VOORTREKKER STREET, INTO R61 TO ABERDEEN, LEFT ONTO R57 TO GRAAF REINET, LEFT ONTO N10 TO MIDDELBURG, LEFT ONTO R58 TO STEYNSBURG, MOLTENO, DORDRECHT, ELLIOT, INDWE, MACLAER, MOUNT FLETCHER STRAIGHT TO MATATIELE AND RETURN THE SAME ROUTE. E20 KHAYELITSHA - TSOLO FROM TAXI RANK AT THE TREK GARAGE KHAYELITSHA, INTO LANSDOWNE ROAD, LEFT INTO MEW WAY, LEFT ONTO N2, ALONG N2, LEFT ONTO R300 TOWARDS N1, ONTO N1, ALONG N1 TO RICHMOND, RIGHT ONTO R398, ALONG R398 TO MIDDELBURG, ONTO R56, ALONG R56 TO INDWE, RIGHT ONTO R396, ALONG R396 TO TAXI RANK AT TSOLO AND RETURN ALONG THE SAME ROUTE. F61 KHAYELITSHA - TELLE BRIDGE _____ FROM TAXI RANK AT TREK GARAGE IN LANSDOWNE ROAD KHAYELITSHA, LEFT INTO

WAY, LEFT ONTO N2, ALONG N2 TO R300, ONTO R300 TO N1, ONTO N1 TO COLESBERG, RIGHT ONTO R58 TO LADY GREY, RIGHT ONTO R393 TO STERKSPRUIT ONTO PALMIET AΤ TELLE BRIDGE AND RETURN ALONG THE SAME ROUTE. KHAYELITSHA - EAST LONDON _____ FROM KHAYELITSHA, LEFT ONTO R300, ONTO N1, ALONG N1, TO BEAUFORT WEST, RIGHT INTO R61 TOWARDS GRAAF REINET, PEASTON, THROUGH JANSENVILLE, SOMERSET, BISHO, MDANTSANE, EAST LONDON AND RETURN THE SAME ROUTE. KHAYELITSHA - JOHNANNESBURG _____ FROM KHAYELITSHA INTO MEW WAY, RIGHT INTO N2 LEFT TO R300 ONTO N1 ALONG Ν1 TO LAINGSBURG, BEAUFORT WEST STRAIGHT INTO N1, THREE SISTER, TURN LEFT N12 VICTORIA WEST BRITSTOWN, HOPE TOWN, BLOEMHOF, KIMBERLEY, WARRENTON, HOPSTAD, VENTERSDORP, POTCHEFSTROOM, JOHANNESBURG AND RETURN. OP.8248199. (2) SIGONYELA EDITOR E ID NO 5207045506082. (3) DISTRICT: WYNBERG. POSTAL ADDRESS: L111 NYERERE STREET, SITE B, KHAYELITSHA, 7784 C/O CODETA - KHAYELITSHA CODETA KUWAIT RANK; SOLOMON, TSHUKU AVE; TRUST FUND OFFICE, SITE C; KHAYELITSHA, 7784. (4) ADDITIONAL AUTHORITY, PERMIT NO. 1785724/1 FROM SIGONYELA EDITOR E (15 X PASSENGERS, DISTRICT: WYNBERG). (5) 1 X 15 PASSENGERS. (6) THE CONVEYANCE OF TAXI PASSENGERS. (7) AUTHORITY: Permit No. 1785724/1 C94 KHAYELITSHA - MITCHELLS PLAIN _____ FROM TAXI RANK IN KHAYELITSHA, LEFT INTO SPINE ROAD, RIGHT INTO SWARTKLIP ROAD, INTO LUZUKO AND DRIFTSAND, INTO SWARTKLIP ROAD, RIGHT INTO IMPERIAL ROAD TO TOWN CENTRE MITCHELLS PLAIN AND RETURN ALONG THE SAME ROUTE. E47 KUWAIT KHAYELITSHA - MITCHELLS PLAIN _____ FROM THE TAXI RANK IN KUWAIT KHAYELITSHA, RIGHT INTO SOLOMON TSHUKU DRIVE, RIGHT INTO LASNSDOWNE ROAD, RIGHT INTO MEW WAY, RIGHT INTO SPINE ROAD, RIGHT INTO A Z BERMAN ROAD, LEFT INTO IMPERIAL ROAD, LEFT INTO 1ST AVE, LEFT INTO TAXI RANK AT MITCHELLS PLAIN AND RETURN ALONG THE SAME ROUTE. E48 KUWAIT KHAYELITSHA - MITCHELLS PLAIN _____ FROM THE TAXI RANK IN KUWAIT KHAYELITSHA, RIGHT INTO SOLOMON TSHUKU DRIVE. LEFT INTO LASNSDOWNE ROAD, LEFT INTO SWARTKLIP ROAD, RIGHT INTO HIGHLANDS ROAD, LEFT INTO A Z BERMAN ROAD, RIGHT INTO IMPERIAL ROAD, LEFT INTO 1ST AVE, LEFT INTO TAXI RANK AT MITCHELLS PLAIN AND RETURN ALONG THE SAME ROUTE. E49 SITE B KHAYELITSHA - MITCHELLS PLAIN _____ FROM TAXI RANK AT SANLAM CENTRE SITE B KHAYELITSHA, LEFT INTO SULANI DRIVE. RIGHT INTO BONGA DRIVE, LEFT INTO PAMA ROAD, LEFT INTO MONGEZI TREET, LEFTINTO BONGA DRIVE, RIGHT INTO SPINE ROAD, RIGHT INTO SWARTKLIP ROAD, LEFT INTO IMPERIAL ROAD, LEFT INTO 1ST AVE, RIGHT INTO 4TH AVE, LEFT INTO TAXI RANK AT MITCHELLS PLAIN AND RETURN ALONG THE SAME ROUTE. E50 MACASSAR KHAYELITSHA - MITCHELLS PLAIN _____

FROM TAXI RANK AT NUWAYS MACASSAR KHAYELITSHA, RIGHT INTO FUKUTHA STRAAT, RIGHT INTO WALTER SISULU ROAD, LEFT INTO STEVE BIKO ROAD, RIGHT INTO SWARTKLIP ROAD, LEFT INTO KATDORING STREET, INTO 1ST AVE, LEFT INTO 4TH AVE, LEFT INTO TAXI RANK AT MITCHELLS PLAIN AND RETURN ALONG THE SAME ROUTE. E51 TOWN TWO KHAYELITSHA - MITCHELLS PLAIN _____ FROM TAXI RANK IN TOWN TWO KHAYELITSHA, RIGHT INTO LANSDOWNE ROAD, LEFT INTO SPINE ROAD, RIGHT INTO 1ST AVE, LEFT INTO NABOOM ROAD MITCHELLS PLAIN AND RETURN ALONG THE SAME ROUTE. E52 LUZUKO RANK KHAYELITSHA - MITCHELLS PLAIN _____ FROM THE LUZUKO TAXI RANK KHAYELITSHA, RIGHT INTO SWARTKLIP ROAD, LEFT INTO SHERFIELD ROAD, INTO A Z BERMAN ROAD, RIGHT INTO 8TH AVE, LEFT INTO 1ST AVE, RIGHT INTO NABOOM ROAD MITCHELLS PLAIN AND RETURN ALONG THE SAME E53 HARARE KHAYELITSHA - MITCHELLS PLAIN _____ FROM TAXI RANK AT HARARE KHAYELITSHA, LEFT INTO NCUMO ROAD, LEFT INTO NTLAZANE ROAD, LEFT INTO NCUMO ROAD, RIGHT INTO BUKWAYO STREET, LEFT INTO STEVE BIKO ROAD, RIGHT INTO MEW WAY, LEFT INTO SPINE ROAD, RIGHT INTO 1ST AVE, LEFT INTO NABOOM ROAD MITCHELLS PLAIN AND RETURN ALONG THE SAME ROUTE. E54 MAKAYA KHAYELITSHA - MITCHELLS PLAIN _____ FROM TAXI RANK AT MAKAYA KHAYELITSHA, RIGHT INTO OSCAR MPETA ROAD, RIGHT INTO JOE GQABI STREET, RIGHT INTO GOVAN MBEKI STREET, LEFT INTO OSCAR MPETA ROAD, RIGHT INTO THAMBO ROAD, LEFT INTO BATANDWA NDONDO ROAD, RIGHT INTO WALTER SISULU ROAD, LEFT INTO SPINE ROAD, RIGHT INTO 1ST AVE, LEFT INTO NABOOM ROAD MITCHELLS PLAIN AND RETURN ALONG THE SAME ROUTE. ADDITIONAL AUTHORITY _____ L80 KHAYELITSHA - WILLOWVALE _____ FROM TAXI RANK AT THE TREK GARAGE IN LANSDOWNE ROAD KHAYELITSHA, LEFT INTO MEW WAY, LEFT ONTO R300, ONTO N1 ALONG N1 TO BEAUFORT WEST, INTO DONKIN STREET, RIGHT INTO VOORTREKKER STREET, INTO R61, ALONG R61 TO ABERDEEN, LEFT ONTO R57 TO GRAAFF REINET, THEN ALONG THE R61 TO QUEENSTOWN, COFIMVABA, TSOMO, NGQAMAKHWE, BUTTERWORTH, IDUTYWA STRAIGHT TO WILLOWVALE AND RETURN. 537 KHAYELITSHA - EAST LONDON _____ FROM THE TREK GARAGE IN LANSDOWNE ROAD KHAYELITSHA, LEFT INTO MEW WAY, LEFT ONTO N2, LEFT ONTO R300, ONTO N1, ALONG N1 UNTIL BEAUFORT WEST, RIGHT TNTO R61, ALONG R61 TOWARDS GRAAFF REINETTE, TURN RIGHT TO PORT ELIZABETH, THROUGH JANSENVILLE, SOMERSET EAST, ADELAIDE, FORT BEAUFORT, MADALA, ALICE. KING WILLIAMS TOWN TO EAST LONDON AND RETURN ALONG THE SAME ROUTE. C38 KHAYELITSHA - QUEENSTOWN _____ FROM THE TAXI RANK AT THE TREK GARAGE IN LANSDOWNE ROAD KHAYELITSHA, LEFT INTO MEW WAY, LEFT ONTO R300, ONTO N1, ALONG N1 TO BEAUFORT WEST, INTO

DONKIN STREET, RIGHT INTO VOORTREKKER STREET, INTO R61, ALONG R61 TO ABERDEEN, LEFT ONTO R57 TO GRAAFF REINET, THEN ALONG THE R61 TO QUEENSTOWN, RIGHT INTO ROBERTSON ROAD, RIGHT INTO CALDERWOOD STREET TO TAXI RANK IN CALDERWOOD STREET QUEENSTOWN AND RETURN ALONG THE SAME ROUTE. F55 KHAYELITSHA - KING WILLIAMSTOWN ------FROM TAXI RANK AT THE TREK GARAGE IN KHAYELITSHA, INTO LANSDOWNE ROAD, LEFT INTO MEW WAY, RIGHT ONTO N2, ALONG N2 TO KING WILLIAMSTOWN AND RETURN ALONG THE SAME ROUTE. L79 KHAYELITSHA - LADY FRERE _____ FROM TAXI RANK AT THE TREK GARAGE IN LANSDOWNE ROAD KHAYELITSHA, LEFT TNTO MEW WAY, LEFT ONTO R300, ONTO N1 ALONG N1 TO BEAUFORT WEST INTO DONKIN STREET, RIGHT INTO VOORTREKKER STREET, INTO R61, ALONG R61 TO ABERDEEN, LEFT ONTO R57 TO GRAAF REINET, THEN ALONG THE R61 TO QUEENSTOWN, STRAIGHT TO LADY FRERE AND RETURN THE SAME ROUTE. E9 KHAYELITSHA - EAST LONDON _____ FROM TAXI RANK AT THE TREK GARAGE IN KHAYELITSHA, INTO LANSDOWNE ROAD, LEFT INTO MEW WAY, RIGHT ONTO N2, ALONG N2 TO KING WILLIAMSTOWN, ALONG N2 TO THE AMALINDA OFF-RAMP IN EAST LONDON, PROCEED ALONG THE OFF-RAMP TO THE STOP STREET, TURN RIGHT INTO VOORTREKKER ROAD AND PROCEED ALONG VOORTREKKER road WHICH BECOMES AMALINDA MAIN ROAD TO THE FRERE HOSPITAL, TURN RIGHT INTO LENNOX ROAD AND PROCEED TO THE 4 WAY STOP AT THE ORIENTAL PLAZA, PROCEED ALONG MILNER ROAD TO THE STOP STREET, TURN RIGHT INTO ST. JOHN'S ROAD TO THE ROBOT, THEN TURN LEFT INTO NORTH WEST EXPRESS WAY, PROCEED ALONG NORTH WEST EXPRESS WAY WHICH BECOMES BUFFALO STREET, TURN INTO EAST LONDON TAXI CITY RANK AND RETURN. E98 KHAYELITSHA - UMTATA _____ FROM THE TAXI RANK AT THE TREK GARAGE IN LANSDOWNE ROAD KHAYELITSHA, LEFT INTO MEW WAY, LEFT ONTO R300, ONTO N1, ALONG N1 TO BEAUFORT WEST, INTO DONKIN STREET, RIGHT INTO VOORTREKKER STREET, INTO R61, ALONG R61 TO ABERDEEN, LEFT ONTO R57 TO GRAAFF REINET, THEN ALONG THE R61 TO QUEENSTOWN, RIGHT INTO ROBERTSON ROAD, RIGHT INTO CALDERWOOD STREET TO TAXI RANK IN CALDERWOOD STREET QUEENSTOWN, INTO R61 TO TAXI RANK IN UMTATA AND RETURN ALONG THE SAME ROUTE. 060 KHAYELITSHA - MDANTSANE FROM KHAYELITSHA LEFT INTO MEW WAY, LEFT ONTO R300, RIGHT ONTO N1 ALONG Ν1 TO BEAUFORT WEST RIGHT ONTO R61 TO ABERDEEN, RIGHT ONTO R63 TO KEISKAMMAHOEK, PROCEED ALONG R352 TO TANDALA, LEFT ONTO N2 TO KING WILLIAMS TOWN, RIGHT INTO WELLINGTON STREET TO TAXI RANK IN KING WILLIAMS TOWN, MDANTSANE AND RETURN THE SAME ROUTE. 061 KHAYELITSHA - MDANTSANE ------FROM KHAYELITSHA LEFT INTO MEW WAY, RIGHT ONTO N2, PAST SOMERSET WEST,

GRABOUW, CALEDON, SWELLENDAM, RIVERSDALE, GEORGE, KNYSNA, HUMANSDORP, PORT ELIZABETH, GRAHAMSTOWN TO FISH RIVER NEAR PEDDIE AND RAY TO KING WILLIAMS TOWN MDANTSANE AND RETURN THE SAME ROUTE. E97 KHAYELITSHA - MDANTSANE _____ FROM TAXI RANK AT THE TREK GARAGE IN KHAYELITSHA, INTO LANSDOWNE ROAD, LEFT INTO MEW WAY, RIGHT ONTO N2, ALONG N2 TO PORT ELIZABETH, INTO R72, ALONG R72 TO TAXI RANK IN MDANTSANE AND RETURN ALONG THE SAME ROUTE SUBJECT TO THE CONDITION THAT ON THE FORWARD JOURNEY NO PASSENGERS ARE PICKED -UP AFTER LEAVING KHAYELITSHA AND ON THE RETURN JOURNEY NO PASSENGERS ARE DROPPED-OFF BEFORE REACHING KHAYELITSHA. E20 KHAYELITSHA - TSOLO FROM TAXI RANK AT THE TREK GARAGE KHAYELITSHA, INTO LANSDOWNE ROAD, LEFT INTO MEW WAY, LEFT ONTO N2, ALONG N2, LEFT ONTO R300 TOWARDS N1, ONTO N1, ALONG N1 TO RICHMOND, RIGHT ONTO R398, ALONG R398 TO MIDDELBURG, ONTO R56, ALONG R56 TO INDWE, RIGHT ONTO R396, ALONG R396 TO TAXI RANK AT TSOLO AND RETURN ALONG THE SAME ROUTE. F61 KHAYELITSHA - TELLE BRIDGE FROM TAXI RANK AT TREK GARAGE IN LANSDOWNE ROAD KHAYELITSHA, LEFT INTO MEW WAY, LEFT ONTO N2, ALONG N2 TO R300, ONTO R300 TO N1, ONTO N1 TO COLESBERG, RIGHT ONTO R58 TO LADY GREY, RIGHT ONTO R393 TO STERKSPRUIT ONTO PALMIET ΑТ TELLE BRIDGE AND RETURN ALONG THE SAME ROUTE. KHAYELITSHA - EAST LONDON _____ FROM KHAYELITSHA, LEFT ONTO R300, ONTO N1, ALONG N1, TO BEAUFORT WEST, RIGHT INTO R61 TOWARDS GRAAF REINET, PEASTON, THROUGH JANSENVILLE, SOMERSET, BISHO, MDANTSANE, EAST LONDON AND RETURN THE SAME ROUTE. KHAYELITSHA - JOHNANNESBURG _____ FROM KHAYELITSHA INTO MEW WAY, RIGHT INTO N2 LEFT TO R300 ONTO N1 ALONG N1 TO LAINGSBURG, BEAUFORT WEST STRAIGHT INTO N1, THREE SISTER, TURN LEFT N12 VICTORIA WEST BRITSTOWN, HOPE TOWN, BLOEMHOF, KIMBERLEY, WARRENTON, HOPSTAD, VENTERSDORP, POTCHEFSTROOM, JOHANNESBURG AND RETURN. OP.8248200. (2) MLONYENI PATRICK THEMBEKILE PT ID NO 6002245762083. (3) DISTRICT: WYNBERG. POSTAL ADDRESS: 37768 HLOLA STREET, HARARE, KHAYELITSHA, 7784 C/O CODETA - KHAYELITSHA CODETA KUWAIT RANK; SOLOMON, TSHUKU AVE; TRUST FUND OFFICE, SITE C; KHAYELITSHA, 7784. (4) ADDITIONAL AUTHORITY, PERMIT NO. 1510502/9 FROM MLONYENI PATRICK THEMBEKILE PT (15 X PASSENGERS, DISTRICT: WYNBERG). (5) 1 X 15 PASSENGERS. (6) THE CONVEYANCE OF TAXI PASSENGERS. (7) AUTHORITY: Permit No. 1510502/9 E47 - KUWAIT KHAYELITSHA - MITCHELLS' PLAIN FROM THE TAXI RANK IN KUWAIT KHAYELITSHA, RIGHT INTO SOLOMON TSHUKU DRIVE, RIGHT INTO LANSDOWNE ROAD, RIGHT INTO MEW WAY, RIGHT INTO SPINE ROAD, RIGHT INTO A Z BERMAN ROAD, LEFT INTO IMPERIAL ROAD, LEFT INTO 1ST AVE, LEFT INTO TAXIR ANK AT

MITCHELL'S PLAIN AND RETURN ALONG THE SAME ROUTE. E48 - KUWAIT KHAYELITSHA - MITCHELL'S PLAIN ***** FROM THE TAXI RANK IN KUWAIT KHAYELITSHA, RIGHT INTO SOLOMON TSHUKU DRIVE, LEFT INTO LANSDOWNE ROAD, LEFT INTO SWARTKLIP ROAD, RIGHT INTO HIGHLANDS ROAD, LEFT INTO A Z BERMAN ROAD, RIGHT INTO IMPERIAL ROAD, LEFT INTO 1ST AVE, LEFT INTO TAXI RANK AT MITCHELL'S PLAIN AND RETURN ALONG THE SAME ROUTE. E49 - SITE B KHAYELITSHA - MITCHELL'S PLAIN FROM TAXI RANK AT SANLAM CENTRE SITE B KHAYELITSHA, LEFT INTO SULANI DRIVE, RIGHT INTO BONGA DRIVE, LEFT INTO PAMA ROAD, LEFT INTO MONGEZI STREET, LEFT INTO BONGA DRIVE, RIGHT INTO SPINE ROAD, RIGHT INTO SWARTKLIP ROAD, LEFT INTO IMPERIAL ROAD, LEFT INTO 1ST AVE, RIGHT INTO 4TH AVE, LEFT INTO TAXI RANK AT MITCHELL'S PLAIN AND RETURN ALONG THE SAME ROUTE. E50 - MACASSAR KHAYELITSHA - MITCHELL'S PLAIN FROM TAXI RANK AT NUWAYS MACASSAR KHAYELITSHA, RIGHT INTO FUKUTHA STRAAT, RIGHT INTO WALTER SISULU ROAD, LEFT INTO STEVE BIKO ROAD, RIGHT INTO SWARTKLIP ROAD, LEFT INTO KATDORING STREET, INTO 1ST AVE, LEFT INTO 4TH AVE, LEFT INTO TAXI RANK AT MITCHELL'S PLAIN AND RETURN ALONG THE SAME ROUTE. C94 KHAYELITSHA - MITCHELL'S PLAIN FROM TAXI RANK IN KHAYELITSHA, LEFT INTO SPINE ROAD, RIGHT INTO SWARTKLIP ROAD, INTO LUZUKO AND DRIFTSAND, INTO SWARTKLIP ROAD, RIGHT INTO IMPERIAL ROAD TO TOWN CENTRE MITCHELL'S PLAIN AND RETURN ALONG THE SAME ROUTE. ADDITIONAL AUTHORITY ------L80 KHAYELITSHA - WILLOWVALE _____ FROM TAXI RANK AT THE TREK GARAGE IN LANSDOWNE ROAD KHAYELITSHA, LEFT INTO MEW WAY, LEFT ONTO R300, ONTO N1 ALONG N1 TO BEAUFORT WEST, INTO DONKIN STREET, RIGHT INTO VOORTREKKER STREET, INTO R61, ALONG R61 TO ABERDEEN, LEFT ONTO R57 TO GRAAFF REINET, THEN ALONG THE R61 TO QUEENSTOWN, COFIMVABA, TSOMO, NGQAMAKHWE, BUTTERWORTH, IDUTYWA STRAIGHT TO WILLOWVALE AND RETURN. 537 KHAYELITSHA - EAST LONDON _____ FROM THE TREK GARAGE IN LANSDOWNE ROAD KHAYELITSHA, LEFT INTO MEW WAY, LEFT ONTO N2, LEFT ONTO R300, ONTO N1, ALONG N1 UNTIL BEAUFORT WEST, RIGHT TNTO R61, ALONG R61 TOWARDS GRAAFF REINETTE, TURN RIGHT TO PORT ELIZABETH, THROUGH JANSENVILLE, SOMERSET EAST, ADELAIDE, FORT BEAUFORT, MADALA, ALTCE. KING WILLIAMS TOWN TO EAST LONDON AND RETURN ALONG THE SAME ROUTE. C38 KHAYELITSHA - QUEENSTOWN FROM THE TAXI RANK AT THE TREK GARAGE IN LANSDOWNE ROAD KHAYELITSHA, LEFT INTO MEW WAY, LEFT ONTO R300, ONTO N1, ALONG N1 TO BEAUFORT WEST, INTO DONKIN STREET, RIGHT INTO VOORTREKKER STREET, INTO R61, ALONG R61 TO

ABERDEEN, LEFT ONTO R57 TO GRAAFF REINET, THEN ALONG THE R61 TO OUEENSTOWN. RIGHT INTO ROBERTSON ROAD, RIGHT INTO CALDERWOOD STREET TO TAXI RANK IN CALDERWOOD STREET QUEENSTOWN AND RETURN ALONG THE SAME ROUTE. F55 KHAYELITSHA - KING WILLIAMSTOWN _____ FROM TAXI RANK AT THE TREK GARAGE IN KHAYELITSHA, INTO LANSDOWNE ROAD, LEFT INTO MEW WAY, RIGHT ONTO N2, ALONG N2 TO KING WILLIAMSTOWN AND RETURN ALONG THE SAME ROUTE. L79 KHAYELITSHA - LADY FRERE _____ FROM TAXI RANK AT THE TREK GARAGE IN LANSDOWNE ROAD KHAYELITSHA, LEFT INTO MEW WAY, LEFT ONTO R300, ONTO N1 ALONG N1 TO BEAUFORT WEST INTO DONKIN STREET, RIGHT INTO VOORTREKKER STREET, INTO R61, ALONG R61 TO ABERDEEN, LEFT ONTO R57 TO GRAAF REINET, THEN ALONG THE R61 TO QUEENSTOWN, STRAIGHT TO LADY FRERE AND RETURN THE SAME ROUTE. E9 KHAYELITSHA - EAST LONDON _____ FROM TAXI RANK AT THE TREK GARAGE IN KHAYELITSHA, INTO LANSDOWNE ROAD, LEFT INTO MEW WAY, RIGHT ONTO N2, ALONG N2 TO KING WILLIAMSTOWN, ALONG N2 TO THE AMALINDA OFF-RAMP IN EAST LONDON, PROCEED ALONG THE OFF-RAMP TO THE STOP STREET, TURN RIGHT INTO VOORTREKKER ROAD AND PROCEED ALONG VOORTREKKER ROAD WHICH BECOMES AMALINDA MAIN ROAD TO THE FRERE HOSPITAL, TURN RIGHT INTO LENNOX ROAD AND PROCEED TO THE 4 WAY STOP AT THE ORIENTAL PLAZA, PROCEED ALONG MILNER ROAD TO THE STOP STREET, TURN RIGHT INTO ST. JOHN'S ROAD TO THE ROBOT, THEN TURN LEFT INTO NORTH WEST EXPRESS WAY, PROCEED ALONG NORTH WEST EXPRESS WAY WHICH BECOMES BUFFALO STREET, TURN INTO EAST LONDON TAXI CITY RANK AND RETURN. E98 KHAYELITSHA - UMTATA _____ FROM THE TAXI RANK AT THE TREK GARAGE IN LANSDOWNE ROAD KHAYELITSHA, LEFT INTO MEW WAY, LEFT ONTO R300, ONTO N1, ALONG N1 TO BEAUFORT WEST, INTO DONKIN STREET, RIGHT INTO VOORTREKKER STREET, INTO R61, ALONG R61 TO ABERDEEN, LEFT ONTO R57 TO GRAAFF REINET, THEN ALONG THE R61 TO QUEENSTOWN, RIGHT INTO ROBERTSON ROAD, RIGHT INTO CALDERWOOD STREET TO TAXI RANK IN CALDERWOOD STREET QUEENSTOWN, INTO R61 TO TAXI RANK IN UMTATA AND RETURN ALONG THE SAME ROUTE. 060 KHAYELITSHA - MDANTSANE _____. FROM KHAYELITSHA LEFT INTO MEW WAY, LEFT ONTO R300, RIGHT ONTO N1 ALONG N1 TO BEAUFORT WEST RIGHT ONTO R61 TO ABERDEEN, RIGHT ONTO R63 TO KEISKAMMAHOEK, PROCEED ALONG R352 TO TANDALA, LEFT ONTO N2 TO KING WILLIAMS TOWN, RIGHT INTO WELLINGTON STREET TO TAXI RANK IN KING WILLIAMS TOWN, MDANTSANE AND RETURN THE SAME ROUTE. 061 KHAYELITSHA - MDANTSANE _____. FROM KHAYELITSHA LEFT INTO MEW WAY, RIGHT ONTO N2, PAST SOMERSET WEST,

GRABOUW, CALEDON, SWELLENDAM, RIVERSDALE, GEORGE, KNYSNA, HUMANSDORP, PORT ELIZABETH, GRAHAMSTOWN TO FISH RIVER NEAR PEDDIE AND RAY TO KING WILLIAMS TOWN MDANTSANE AND RETURN THE SAME ROUTE. E97 KHAYELITSHA - MDANTSANE _____ FROM TAXI RANK AT THE TREK GARAGE IN KHAYELITSHA, INTO LANSDOWNE ROAD, LEFT INTO MEW WAY, RIGHT ONTO N2, ALONG N2 TO PORT ELIZABETH, INTO R72, ALONG R72 TO TAXI RANK IN MDANTSANE AND RETURN ALONG THE SAME ROUTE SUBJECT TO THE CONDITION THAT ON THE FORWARD JOURNEY NO PASSENGERS ARE PICKED -UP AFTER LEAVING KHAYELITSHA AND ON THE RETURN JOURNEY NO PASSENGERS ARE DROPPED-OFF BEFORE REACHING KHAYELITSHA. M51 KHAYELITSHA - MATATIELE ------FROM TAXI RANK AT THE TREK GARAGE IN LANSDOWNE ROAD KHAYELITSHA, LEFT TNTO MEW-WAY, LEFT ONTO R300, ONTO N1 ALONG N1 TO BEAUFORT WEST, INTO DONKIN STREET, RIGHT INTO VOORTREKKER STREET, INTO R61 TO ABERDEEN, LEFT ONTO R57 TO GRAAF REINET, LEFT ONTO N10 TO MIDDELBURG, LEFT ONTO R58 TO STEYNSBURG, MOLTENO, DORDRECHT, ELLIOT, INDWE, MACLAER, MOUNT FLETCHER STRAIGHT TO MATATIELE AND RETURN THE SAME ROUTE. E20 KHAYELITSHA - TSOLO _____ FROM TAXI RANK AT THE TREK GARAGE KHAYELITSHA, INTO LANSDOWNE ROAD, LEFT INTO MEW WAY, LEFT ONTO N2, ALONG N2, LEFT ONTO R300 TOWARDS N1, ONTO N1, ALONG N1 TO RICHMOND, RIGHT ONTO R398, ALONG R398 TO MIDDELBURG, ONTO R56, ALONG R56 TO INDWE, RIGHT ONTO R396, ALONG R396 TO TAXI RANK AT TSOLO AND RETURN ALONG THE SAME ROUTE. F61 KHAYELITSHA - TELLE BRIDGE _____ FROM TAXI RANK AT TREK GARAGE IN LANSDOWNE ROAD KHAYELITSHA, LEFT INTO MEW WAY, LEFT ONTO N2, ALONG N2 TO R300, ONTO R300 TO N1, ONTO N1 TO COLESBERG, RIGHT ONTO R58 TO LADY GREY, RIGHT ONTO R393 TO STERKSPRUIT ONTO PALMIET AΤ TELLE BRIDGE AND RETURN ALONG THE SAME ROUTE. KHAYELITSHA - EAST LONDON _____ FROM KHAYELITSHA, LEFT ONTO R300, ONTO N1, ALONG N1, TO BEAUFORT WEST, RIGHT INTO R61 TOWARDS GRAAF REINET, PEASTON, THROUGH JANSENVILLE, SOMERSET, BISHO, MDANTSANE, EAST LONDON AND RETURN THE SAME ROUTE. KHAYELITSHA - JOHNANNESBURG FROM KHAYELITSHA INTO MEW WAY, RIGHT INTO N2 LEFT TO R300 ONTO N1 ALONG Ν1 TO LAINGSBURG, BEAUFORT WEST STRAIGHT INTO N1, THREE SISTER, TURN LEFT N12 VICTORIA WEST BRITSTOWN, HOPE TOWN, BLOEMHOF, KIMBERLEY, WARRENTON, HOPSTAD, VENTERSDORP, POTCHEFSTROOM, JOHANNESBURG AND RETURN. OP.8248202. (2) MAGWA NCUMISA N ID NO 7103100862080. (3) DISTRICT:

WYNBERG. POSTAL ADDRESS: 6029, 16 MTAVUNA ROAD, EXSTENSION 6, MFULENI, 7100 C/O CODETA - KHAYELITSHA CODETA KUWAIT RANK; SOLOMON, TSHUKU AVE; TRUST FUND OFFICE, SITE C; KHAYELITSHA, 7784. (4) ADDITIONAL AUTHORITY, PERMIT NO. 1709342/1 FROM MAGWA NCUMISA N (14 X PASSENGERS, DISTRICT: WYNBERG). (5) 1 X 14 PASSENGERS. (6) THE CONVEYANCE OF TAXI PASSENGERS. (7) AUTHORITY: Permit No. 1709342/1 C94 KHAYELITSHA - MITCHELL'S PLAIN ------FROM TAXI RANK IN KHAYELITSHA, LEFT INTO SPINE ROAD, RIGHT INTO SWARTKLIP ROAD, INTO LUZUKO AND DRIFTSAND, INTO SWARTKLIP ROAD, RIGHT INTO IMPERIAL ROAD TO TOWN CENTRE MITCHELLS PLAIN AND RETURN ALONG THE SAME ROUTE. E47 KUWAIT KHAYELITSHA - MITCHELL'S PLAIN ------FROM THE TAXI RANK IN KUWAIT KHAYELITSHA, RIGHT INTO SOLOMON TSHUKU DRIVE, RIGHT INTO LASNSDOWNE ROAD, RIGHT INTO MEW WAY, RIGHT INTO SPINE ROAD, RIGHT INTO A Z BERMAN ROAD, LEFT INTO IMPERIAL ROAD, LEFT INTO 1ST AVE, LEFT INTO TAXI RANK AT MITCHELLS PLAIN AND RETURN ALONG THE SAME ROUTE. E48 KUWAIT KHAYELITSHA -MITCHELLS PLAIN _____ FROM THE TAXI RANK IN KUWAIT KHAYELITSHA, RIGHT INTO SOLOMON TSHUKU DRIVE, LEFT INTO LANSDOWNE ROAD, LEFT INTO SWARTKLIP ROAD, RIGHT INTO HIGHLANDS ROAD, LEFT INTO A Z BERMAN ROAD, RIGHT INTO IMPERIAL ROAD, LEFT INTO 1ST AVE, LEFT INTO TAXI RANK AT MITCHELLS PLAIN AND RETURN ALONG THE SAME ROUTE. E79 KUWAIT - HARARE _____ FROM TAXI RANK IN SITE C KUWAIT, LEFT INTO SOLOMON TSHUKU STREET, LEFT INTO MAPHONGWANA AVE, RIGHT INTO LANSDOWNE ROAD, INTO LUZUKO AND DRIFTSAND, INTO OLD FAURE ROAD, BACK INTO LANSDOWNE ROAD, RIGHT INTO MEW WAY, LEFT INTO PAMA ROAD, RIGHT INTO KUSANA ROAD, RIGHT INTO MAKABENI ROAD, LEFT INTO SPINE ROAD, LEFT INTO NTLAZANE ROAD, RIGHT INTO STEVE BIKO ROAD, LEFT INTO BUKWAYO ROAD, RIGHT INTO NCUMO ROAD, RIGHT INTO FUNZA STREET, INTO KUYASA, INTO WALTER SISULU ROAD, INTO MAKAYA OSCAR MPETHA, INTO TAMBO ROAD, INTO BATANDWA NDONDO ROAD TO HARARE AND RETURN ALONG THE SAME ROUTE. E80 KUWAIT - MAKAZA _____ FROM TAXI RANK IN SITE C KUWAIT, LEFT INTO SOLOMON TSHUKU STREET, LEFT TNTO MAPHONGWANA AVE, RIGHT INTO LANSDOWNE ROAD, INTO LUZUKO AND DRIFTSAND, INTO OLD FAURE ROAD, BACK INTO LANSDOWNE ROAD, RIGHT INTO MEW WAY, LEFT INTO PAMA ROAD, RIGHT INTO KUSANA ROAD, RIGHT INTO MAKABENI ROAD, LEFT INTO SPINE ROAD, INTO LWANDLE DRIVE, INTO ALBERTINA SISULU, INTO MONGEZI ROAD, INTO LAWULO, RIGHT INTO LANSDOWNE ROAD, INTO TUTUAVE, RIGHT INTO LINDELA ROAD TO MAKAZA AND RETURN ALONG THE SAME ROUTE. E81 KUWAIT - MACASSAR -----FROM TAXI RANK IN SITE C KUWAIT, RIGHT INTO SOLOMON TSHUKU STREET, LEFT INTO LANSDOWNE ROAD, RIGHT INTO MEW WAY, LEFT INTO PAMA ROAD, LEFT INTO BONGA DRIVE (M45), INTO SULANI DRIVE, INTO NYATHI AVE, INTO LANSDOWNE ROAD,

RIGHT INTO FUKUTHA ROAD, INTO CEKECHA ROAD TO MACASSAR AND RETURN ALONG THE

SAME ROUTE. ADDITIONAL AUTHORITY L80 KHAYELITSHA - WILLOWVALE _____ FROM TAXI RANK AT THE TREK GARAGE IN LANSDOWNE ROAD KHAYELITSHA, LEFT TNTO MEW WAY, LEFT ONTO R300, ONTO N1 ALONG N1 TO BEAUFORT WEST, INTO DONKIN STREET, RIGHT INTO VOORTREKKER STREET, INTO R61, ALONG R61 TO ABERDEEN, LEFT ONTO R57 TO GRAAFF REINET, THEN ALONG THE R61 TO QUEENSTOWN, COFIMVABA, TSOMO, NGQAMAKHWE, BUTTERWORTH, IDUTYWA STRAIGHT TO WILLOWVALE AND RETURN. 537 KHAYELITSHA - EAST LONDON _____ FROM THE TREK GARAGE IN LANSDOWNE ROAD KHAYELITSHA, LEFT INTO MEW WAY, LEFT ONTO N2, LEFT ONTO R300, ONTO N1, ALONG N1 UNTIL BEAUFORT WEST, RIGHT TNTO R61, ALONG R61 TOWARDS GRAAFF REINETTE, TURN RIGHT TO PORT ELIZABETH, THROUGH JANSENVILLE, SOMERSET EAST, ADELAIDE, FORT BEAUFORT, MADALA, ALICE, KING WILLIAMS TOWN TO EAST LONDON AND RETURN ALONG THE SAME ROUTE. C38 KHAYELITSHA - QUEENSTOWN ------FROM THE TAXI RANK AT THE TREK GARAGE IN LANSDOWNE ROAD KHAYELITSHA, LEFT INTO MEW WAY, LEFT ONTO R300, ONTO N1, ALONG N1 TO BEAUFORT WEST, INTO DONKIN STREET, RIGHT INTO VOORTREKKER STREET, INTO R61, ALONG R61 TO ABERDEEN, LEFT ONTO R57 TO GRAAFF REINET, THEN ALONG THE R61 TO OUEENSTOWN, RIGHT INTO ROBERTSON ROAD, RIGHT INTO CALDERWOOD STREET TO TAXI RANK IN CALDERWOOD STREET QUEENSTOWN AND RETURN ALONG THE SAME ROUTE. F55 KHAYELITSHA - KING WILLIAMSTOWN _____ FROM TAXI RANK AT THE TREK GARAGE IN KHAYELITSHA, INTO LANSDOWNE ROAD, LEFT INTO MEW WAY, RIGHT ONTO N2, ALONG N2 TO KING WILLIAMSTOWN AND RETURN ALONG THE SAME ROUTE. L79 KHAYELITSHA - LADY FRERE ------FROM TAXI RANK AT THE TREK GARAGE IN LANSDOWNE ROAD KHAYELITSHA, LEFT TNTO MEW WAY, LEFT ONTO R300, ONTO N1 ALONG N1 TO BEAUFORT WEST INTO DONKIN STREET, RIGHT INTO VOORTREKKER STREET, INTO R61, ALONG R61 TO ABERDEEN, LEFT ONTO R57 TO GRAAF REINET, THEN ALONG THE R61 TO QUEENSTOWN, STRAIGHT TO LADY FRERE AND RETURN THE SAME ROUTE. E9 KHAYELITSHA - EAST LONDON _____ FROM TAXI RANK AT THE TREK GARAGE IN KHAYELITSHA, INTO LANSDOWNE ROAD, LEFT INTO MEW WAY, RIGHT ONTO N2, ALONG N2 TO KING WILLIAMSTOWN, ALONG N2 TO THE AMALINDA OFF-RAMP IN EAST LONDON, PROCEED ALONG THE OFF-RAMP TO THE STOP STREET, TURN RIGHT INTO VOORTREKKER ROAD AND PROCEED ALONG VOORTREKKER ROAD WHICH BECOMES AMALINDA MAIN ROAD TO THE FRERE HOSPITAL, TURN RIGHT INTO LENNOX ROAD AND PROCEED TO THE 4 WAY STOP AT THE ORIENTAL PLAZA, PROCEED

ALONG MILNER ROAD TO THE STOP STREET, TURN RIGHT INTO ST. JOHN'S ROAD TO THE ROBOT, THEN TURN LEFT INTO NORTH WEST EXPRESS WAY, PROCEED ALONG NORTH WEST EXPRESS WAY WHICH BECOMES BUFFALO STREET, TURN INTO EAST LONDON TAXI CITY RANK AND RETURN. E98 KHAYELITSHA - UMTATA ------FROM THE TAXI RANK AT THE TREK GARAGE IN LANSDOWNE ROAD KHAYELITSHA, LEFT INTO MEW WAY, LEFT ONTO R300, ONTO N1, ALONG N1 TO BEAUFORT WEST, INTO DONKIN STREET, RIGHT INTO VOORTREKKER STREET, INTO R61, ALONG R61 TO ABERDEEN, LEFT ONTO R57 TO GRAAFF REINET, THEN ALONG THE R61 TO QUEENSTOWN, RIGHT INTO ROBERTSON ROAD, RIGHT INTO CALDERWOOD STREET TO TAXI RANK IN CALDERWOOD STREET QUEENSTOWN, INTO R61 TO TAXI RANK IN UMTATA AND RETURN ALONG THE SAME ROUTE. 060 KHAYELITSHA - MDANTSANE _____ FROM KHAYELITSHA LEFT INTO MEW WAY, LEFT ONTO R300, RIGHT ONTO N1 ALONG Ν1 TO BEAUFORT WEST RIGHT ONTO R61 TO ABERDEEN, RIGHT ONTO R63 TO KEISKAMMAHOEK, PROCEED ALONG R352 TO TANDALA, LEFT ONTO N2 TO KING WILLIAMS TOWN, RIGHT INTO WELLINGTON STREET TO TAXI RANK IN KING WILLIAMS TOWN, MDANTSANE AND RETURN THE SAME ROUTE. 061 KHAYELITSHA - MDANTSANE -------FROM KHAYELITSHA LEFT INTO MEW WAY, RIGHT ONTO N2, PAST SOMERSET WEST, GRABOUW, CALEDON, SWELLENDAM, RIVERSDALE, GEORGE, KNYSNA, HUMANSDORP, PORT ELIZABETH, GRAHAMSTOWN TO FISH RIVER NEAR PEDDIE AND RAY TO KING WILLIAMS TOWN MDANTSANE AND RETURN THE SAME ROUTE. E97 KHAYELITSHA - MDANTSANE FROM TAXI RANK AT THE TREK GARAGE IN KHAYELITSHA, INTO LANSDOWNE ROAD, LEFT INTO MEW WAY, RIGHT ONTO N2, ALONG N2 TO PORT ELIZABETH, INTO R72, ALONG R72 TO TAXI RANK IN MDANTSANE AND RETURN ALONG THE SAME ROUTE SUBJECT TO THE CONDITION THAT ON THE FORWARD JOURNEY NO PASSENGERS ARE PICKED -UP AFTER LEAVING KHAYELITSHA AND ON THE RETURN JOURNEY NO PASSENGERS ARE DROPPED-OFF BEFORE REACHING KHAYELITSHA. M51 KHAYELITSHA - MATATIELE -------FROM TAXI RANK AT THE TREK GARAGE IN LANSDOWNE ROAD KHAYELITSHA, LEFT TNTO MEW-WAY, LEFT ONTO R300, ONTO N1 ALONG N1 TO BEAUFORT WEST, INTO DONKIN STREET, RIGHT INTO VOORTREKKER STREET, INTO R61 TO ABERDEEN, LEFT ONTO R57 TO GRAAF REINET, LEFT ONTO N10 TO MIDDELBURG, LEFT ONTO R58 TO STEYNSBURG, MOLTENO, DORDRECHT, ELLIOT, INDWE, MACLAER, MOUNT FLETCHER STRAIGHT TO MATATIELE AND RETURN THE SAME ROUTE. E20 KHAYELITSHA - TSOLO FROM TAXI RANK AT THE TREK GARAGE KHAYELITSHA, INTO LANSDOWNE ROAD, LEFT INTO MEW WAY, LEFT ONTO N2, ALONG N2, LEFT ONTO R300 TOWARDS N1, ONTO N1, ALONG N1 TO RICHMOND, RIGHT ONTO R398, ALONG R398 TO MIDDELBURG, ONTO R56, ALONG R56 TO INDWE, RIGHT ONTO R396, ALONG R396 TO TAXI RANK AT TSOLO AND RETURN ALONG THE SAME ROUTE. F61 KHAYELITSHA - TELLE BRIDGE FROM TAXI RANK AT TREK GARAGE IN LANSDOWNE ROAD KHAYELITSHA, LEFT INTO MEW WAY, LEFT ONTO N2, ALONG N2 TO R300, ONTO R300 TO N1, ONTO N1 TO COLESBERG, RIGHT ONTO R58 TO LADY GREY, RIGHT ONTO R393 TO STERKSPRUIT ONTO PALMIET ΑТ TELLE BRIDGE AND RETURN ALONG THE SAME ROUTE. KHAYELITSHA - EAST LONDON _____ FROM KHAYELITSHA, LEFT ONTO R300, ONTO N1, ALONG N1, TO BEAUFORT WEST, RIGHT INTO R61 TOWARDS GRAAF REINET, PEASTON, THROUGH JANSENVILLE, SOMERSET, BISHO, MDANTSANE, EAST LONDON AND RETURN THE SAME ROUTE. KHAYELITSHA - JOHNANNESBURG _____ FROM KHAYELITSHA INTO MEW WAY, RIGHT INTO N2 LEFT TO R300 ONTO N1 ALONG Ν1 TO LAINGSBURG, BEAUFORT WEST STRAIGHT INTO N1, THREE SISTER, TURN LEFT N12 VICTORIA WEST BRITSTOWN, HOPE TOWN, BLOEMHOF, KIMBERLEY, WARRENTON, HOPSTAD, VENTERSDORP, POTCHEFSTROOM, JOHANNESBURG AND RETURN. OP.8248205. (2) KABINGESI MXOLISI M ID NO 5901017309083. (3) DISTRICT: WYNBERG. POSTAL ADDRESS: SOLOMON TSHUKU AVENUE, SITE C, KHAYELITSHA, 7784 C/O CODETA - KHAYELITSHA CODETA KUWAIT RANK; SOLOMON, TSHUKU AVE; TRUST FUND OFFICE, SITE C; KHAYELITSHA, 7784. (4) ADDITIONAL AUTHORITY, PERMIT NO. 1786041/1 FROM KABINGESI MXOLISI M (15 X PASSENGERS, DISTRICT: WYNBERG). (5) 1 X 15 PASSENGERS. (6) THE CONVEYANCE OF TAXI PASSENGERS. (7) AUTHORITY: Permit No. 1786041/1 C94 KHAYELITSHA - MITCHELLS PLAIN _____ FROM TAXI RANK IN KHAYELITSHA, LEFT INTO SPINE ROAD, RIGHT INTO SWARTKLIP ROAD, INTO LUZUKO AND DRIFTSAND, INTO SWARTKLIP ROAD, RIGHT INTO IMPERIAL ROAD TO TOWN CENTRE MITCHELLS PLAIN AND RETURN ALONG THE SAME ROUTE. E47 KUWAIT KHAYELITSHA - MITCHELL'S PLAIN _____ FROM THE TAXI RANK IN KUWAIT KHAYELITSHA, RIGHT INTO SOLOMON TSHUKU DRIVE, RIGHT INTO LASNSDOWNE ROAD, RIGHT INTO MEW WAY, RIGHT INTO SPINE ROAD, RIGHT INTO A Z BERMAN ROAD, LEFT INTO IMPERIAL ROAD, LEFT INTO 1ST AVE, LEFT INTO TAXI RANK AT MITCHELLS PLAIN AND RETURN ALONG THE SAME ROUTE. E48 KUWAIT KHAYELITSHA - MITCHELLS PLAIN _____ FROM THE TAXI RANK IN KUWAIT KHAYELITSHA, RIGHT INTO SOLOMON TSHUKU DRIVE, LEFT INTO LASNSDOWNE ROAD, LEFT INTO SWARTKLIP ROAD, RIGHT INTO HIGHLANDS ROAD, LEFT INTO A Z BERMAN ROAD, RIGHT INTO IMPERIAL ROAD, LEFT INTO 1ST AVE, LEFT INTO TAXI RANK AT MITCHELLS PLAIN AND RETURN ALONG THE SAME ROUTE. E49 SITE B KHAYELITSHA - MITCHELLS PLAIN _____ FROM TAXI RANK AT SANLAM CENTRE SITE B KHAYELITSHA, LEFT INTO SULANI DRIVE, RIGHT INTO BONGA DRIVE, LEFT INTO PAMA ROAD, LEFT INTO MONGEZI TREET, LEFT

INTO BONGA DRIVE, RIGHT INTO SPINE ROAD, RIGHT INTO SWARTKLIP ROAD, LEFT INTO IMPERIAL ROAD, LEFT INTO 1ST AVE, RIGHT INTO 4TH AVE, LEFT INTO TAXI RANK AT MITCHELLS PLAIN AND RETURN ALONG THE SAME ROUTE. E50 MACASSAR KHAYELITSHA - MITCHELLS PLAIN _____ FROM TAXI RANK AT NUWAYS MACASSAR KHAYELITSHA, RIGHT INTO FUKUTHA STRAAT, RIGHT INTO WALTER SISULU ROAD, LEFT INTO STEVE BIKO ROAD, RIGHT INTO SWARTKLIP ROAD, LEFT INTO KATDORING STREET, INTO 1ST AVE, LEFT INTO 4TH AVE, LEFT INTO TAXI RANK AT MITCHELLS PLAIN AND RETURN ALONG THE SAME ROUTE. E51 TOWN TWO KHAYELITSHA - MITCHELLS PLAIN -----FROM TAXI RANK IN TOWN TWO KHAYELITSHA, RIGHT INTO LANSDOWNE ROAD, LEFT INTO SPINE ROAD, RIGHT INTO 1ST AVE, LEFT INTO NABOOM ROAD MITCHELLS PLAIN AND RETURN ALONG THE SAME ROUTE. E52 LUZUKO RANK KHAYELITSHA - MITCHELL'S PLAIN _____ FROM THE LUZUKO TAXI RANK KHAYELITSHA, RIGHT INTO SWARTKLIP ROAD, LEFT TNTO SHERFIELD ROAD, INTO A Z BERMAN ROAD, RIGHT INTO 8TH AVE, LEFT INTO 1ST AVE, RIGHT INTO NABOOM ROAD MITCHELLS PLAIN AND RETURN ALONG THE SAME ROUTE. E53 HARARE KHAYELITSHA - MITCHELLS PLAIN _____ FROM TAXI RANK AT HARARE KHAYELITSHA, LEFT INTO NCUMO ROAD, LEFT INTO NTLAZANE ROAD, LEFT INTO NCUMO ROAD, RIGHT INTO BUKWAYO STREET, LEFT INTO STEVE BIKO ROAD, RIGHT INTO MEW WAY, LEFT INTO SPINE ROAD, RIGHT INTO 1ST AVE, LEFT INTO NABOOM ROAD MITCHELLS PLAIN AND RETURN ALONG THE SAME ROUTE. E54 MAKAYA KHAYELITSHA - MITCHELLS PLAIN _____ FROM TAXI RANK AT MAKAYA KHAYELITSHA, RIGHT INTO OSCAR MPETA ROAD, RIGHT INTO JOE GQABI STREET, RIGHT INTO GOVAN MBEKI STREET, LEFT INTO OSCAR MPETA ROAD, RIGHT INTO THAMBO ROAD, LEFT INTO BATANDWA NDONDO ROAD, RIGHT INTO WALTER SISULU ROAD, LEFT INTO SPINE ROAD, RIGHT INTO 1ST AVE, LEFT INTO NABOOM ROAD MITCHELLS PLAIN AND RETURN ALONG THE SAME ROUTE. ADDITIONAL AUTHORITY _____ L80 KHAYELITSHA - WILLOWVALE FROM TAXI RANK AT THE TREK GARAGE IN LANSDOWNE ROAD KHAYELITSHA, LEFT TNTO MEW WAY, LEFT ONTO R300, ONTO N1 ALONG N1 TO BEAUFORT WEST, INTO DONKIN STREET, RIGHT INTO VOORTREKKER STREET, INTO R61, ALONG R61 TO ABERDEEN, LEFT ONTO R57 TO GRAAFF REINET, THEN ALONG THE R61 TO QUEENSTOWN, COFIMVABA, TSOMO, NGQAMAKHWE, BUTTERWORTH, IDUTYWA STRAIGHT TO WILLOWVALE AND RETURN. 537 KHAYELITSHA - EAST LONDON _____ FROM THE TREK GARAGE IN LANSDOWNE ROAD KHAYELITSHA, LEFT INTO MEW WAY, LEFT ONTO N2, LEFT ONTO R300, ONTO N1, ALONG N1 UNTIL BEAUFORT WEST, RIGHT INTO R61, ALONG R61 TOWARDS GRAAFF REINETTE, TURN RIGHT TO PORT ELIZABETH,

THROUGH JANSENVILLE, SOMERSET EAST, ADELAIDE, FORT BEAUFORT, MADALA, ALICE. KING WILLIAMS TOWN TO EAST LONDON AND RETURN ALONG THE SAME ROUTE. C38 KHAYELITSHA - QUEENSTOWN _____ FROM THE TAXI RANK AT THE TREK GARAGE IN LANSDOWNE ROAD KHAYELITSHA, LEFT INTO MEW WAY, LEFT ONTO R300, ONTO N1, ALONG N1 TO BEAUFORT WEST, INTO DONKIN STREET, RIGHT INTO VOORTREKKER STREET, INTO R61, ALONG R61 TO ABERDEEN, LEFT ONTO R57 TO GRAAFF REINET, THEN ALONG THE R61 TO OUEENSTOWN. RIGHT INTO ROBERTSON ROAD, RIGHT INTO CALDERWOOD STREET TO TAXI RANK IN CALDERWOOD STREET QUEENSTOWN AND RETURN ALONG THE SAME ROUTE. F55 KHAYELITSHA - KING WILLIAMSTOWN _____ FROM TAXI RANK AT THE TREK GARAGE IN KHAYELITSHA, INTO LANSDOWNE ROAD, LEFT INTO MEW WAY, RIGHT ONTO N2, ALONG N2 TO KING WILLIAMSTOWN AND RETURN ALONG THE SAME ROUTE. L79 KHAYELITSHA - LADY FRERE _____ FROM TAXI RANK AT THE TREK GARAGE IN LANSDOWNE ROAD KHAYELITSHA, LEFT INTO MEW WAY, LEFT ONTO R300, ONTO N1 ALONG N1 TO BEAUFORT WEST INTO DONKIN STREET, RIGHT INTO VOORTREKKER STREET, INTO R61, ALONG R61 TO ABERDEEN, LEFT ONTO R57 TO GRAAF REINET, THEN ALONG THE R61 TO QUEENSTOWN, STRAIGHT TO LADY FRERE AND RETURN THE SAME ROUTE. E9 KHAYELITSHA - EAST LONDON _____ FROM TAXI RANK AT THE TREK GARAGE IN KHAYELITSHA, INTO LANSDOWNE ROAD, TEET INTO MEW WAY, RIGHT ONTO N2, ALONG N2 TO KING WILLIAMSTOWN, ALONG N2 TO THEAMALINDA OFF-RAMP IN EAST LONDON, PROCEED ALONG THE OFF-RAMP TO THE STOP STREET, TURN RIGHT INTO VOORTREKKER ROAD AND PROCEED ALONG VOORTREKKER ROAD WHICH BECOMES AMALINDA MAIN ROAD TO THE FRERE HOSPITAL, TURN RIGHT INTO LENNOX ROAD AND PROCEED TO THE 4 WAY STOP AT THE ORIENTAL PLAZA, PROCEED ALONG MILNER ROAD TO THE STOP STREET, TURN RIGHT INTO ST. JOHN'S ROAD TO THE ROBOT, THEN TURN LEFT INTO NORTH WEST EXPRESS WAY, PROCEED ALONG NORTH WEST EXPRESS WAY WHICH BECOMES BUFFALO STREET, TURN INTO EAST LONDON TAXI CITY RANK AND RETURN. E98 KHAYELITSHA - UMTATA _____ FROM THE TAXI RANK AT THE TREK GARAGE IN LANSDOWNE ROAD KHAYELITSHA, LEFT INTO MEW WAY, LEFT ONTO R300, ONTO N1, ALONG N1 TO BEAUFORT WEST, INTO DONKIN STREET, RIGHT INTO VOORTREKKER STREET, INTO R61, ALONG R61 TO ABERDEEN, LEFT ONTO R57 TO GRAAFF REINET, THEN ALONG THE R61 TO QUEENSTOWN, RIGHT INTO ROBERTSON ROAD, RIGHT INTO CALDERWOOD STREET TO TAXI RANK IN CALDERWOOD STREET QUEENSTOWN, INTO R61 TO TAXI RANK IN UMTATA AND RETURN ALONG THE SAME ROUTE. 060 KHAYELITSHA - MDANTSANE _____. FROM KHAYELITSHA LEFT INTO MEW WAY, LEFT ONTO R300, RIGHT ONTO N1 ALONG Ν1 TO BEAUFORT WEST RIGHT ONTO R61 TO ABERDEEN, RIGHT ONTO R63 TO

KEISKAMMAHOEK, PROCEED ALONG R352 TO TANDALA, LEFT ONTO N2 TO KING WILLIAMS TOWN, RIGHT INTO WELLINGTON STREET TO TAXI RANK IN KING WILLIAMS TOWN, MDANTSANE AND RETURN THE SAME ROUTE. 061 KHAYELITSHA - MDANTSANE _____ FROM KHAYELITSHA LEFT INTO MEW WAY, RIGHT ONTO N2, PAST SOMERSET WEST, GRABOUW, CALEDON, SWELLENDAM, RIVERSDALE, GEORGE, KNYSNA, HUMANSDORP, PORT ELIZABETH, GRAHAMSTOWN TO FISH RIVER NEAR PEDDIE AND RAY TO KING WILLIAMS TOWN MDANTSANE AND RETURN THE SAME ROUTE. E97 KHAYELITSHA - MDANTSANE _____ FROM TAXI RANK AT THE TREK GARAGE IN KHAYELITSHA, INTO LANSDOWNE ROAD, LEFT INTO MEW WAY, RIGHT ONTO N2, ALONG N2 TO PORT ELIZABETH, INTO R72, ALONG R72 TO TAXI RANK IN MDANTSANE AND RETURN ALONG THE SAME ROUTE SUBJECT TO THE CONDITION THAT ON THE FORWARD JOURNEY NO PASSENGERS ARE PICKED -UP AFTER LEAVING KHAYELITSHA AND ON THE RETURN JOURNEY NO PASSENGERS ARE DROPPED-OFF BEFORE REACHING KHAYELITSHA. M51 KHAYELITSHA - MATATIELE _____ FROM TAXI RANK AT THE TREK GARAGE IN LANSDOWNE ROAD KHAYELITSHA, LEFT INTO MEW-WAY, LEFT ONTO R300, ONTO N1 ALONG N1 TO BEAUFORT WEST, INTO DONKIN STREET, RIGHT INTO VOORTREKKER STREET, INTO R61 TO ABERDEEN, LEFT ONTO R57 TO GRAAF REINET, LEFT ONTO N10 TO MIDDELBURG, LEFT ONTO R58 TO STEYNSBURG, MOLTENO, DORDRECHT, ELLIOT, INDWE, MACLAER, MOUNT FLETCHER STRAIGHT TO MATATIELE AND RETURN THE SAME ROUTE. E20 KHAYELITSHA - TSOLO _____ FROM TAXI RANK AT THE TREK GARAGE KHAYELITSHA, INTO LANSDOWNE ROAD, LEFT INTO MEW WAY, LEFT ONTO N2, ALONG N2, LEFT ONTO R300 TOWARDS N1, ONTO N1, ALONG N1 TO RICHMOND, RIGHT ONTO R398, ALONG R398 TO MIDDELBURG, ONTO R56, ALONG R56 TO INDWE, RIGHT ONTO R396, ALONG R396 TO TAXI RANK AT TSOLO AND RETURN ALONG THE SAME ROUTE. F61 KHAYELITSHA - TELLE BRIDGE _____ FROM TAXI RANK AT TREK GARAGE IN LANSDOWNE ROAD KHAYELITSHA, LEFT INTO MEW WAY, LEFT ONTO N2, ALONG N2 TO R300, ONTO R300 TO N1, ONTO N1 TO COLESBERG, RIGHT ONTO R58 TO LADY GREY, RIGHT ONTO R393 TO STERKSPRUIT ONTO PALMIET AΤ TELLE BRIDGE AND RETURN ALONG THE SAME ROUTE. KHAYELITSHA - EAST LONDON _____ FROM KHAYELITSHA, LEFT ONTO R300, ONTO N1, ALONG N1, TO BEAUFORT WEST, RIGHT INTO R61 TOWARDS GRAAF REINET, PEASTON, THROUGH JANSENVILLE, SOMERSET, BISHO, MDANTSANE, EAST LONDON AND RETURN THE SAME ROUTE. KHAYELITSHA - JOHNANNESBURG ------FROM KHAYELITSHA INTO MEW WAY, RIGHT INTO N2 LEFT TO R300 ONTO N1 ALONG Ν1

TO LAINGSBURG, BEAUFORT WEST STRAIGHT INTO N1, THREE SISTER, TURN LEFT N12 VICTORIA WEST BRITSTOWN, HOPE TOWN, BLOEMHOF, KIMBERLEY, WARRENTON, HOPSTAD, VENTERSDORP, POTCHEFSTROOM, JOHANNESBURG AND RETURN. OP.8248206. (2) MLONYENI PATRICK THEMBEKILE PT ID NO 6002245762083. (3) DISTRICT: WYNBERG. POSTAL ADDRESS: 37768 HLOLA STREET, HARARE, KHAYELITSHA, 7784 C/O CODETA - KHAYELITSHA CODETA KUWAIT RANK; SOLOMON, TSHUKU AVE; TRUST FUND OFFICE, SITE C; KHAYELITSHA, 7784. (4) ADDITIONAL AUTHORITY, PERMIT NO. 1507559/8 FROM MLONYENI PATRICK THEMBEKILE PT (13 X PASSENGERS, DISTRICT: WYNBERG). (5) 1 X 13 PASSENGERS. (6) THE CONVEYANCE OF TAXI PASSENGERS. (7) AUTHORITY: Permit No. 1507559/8 EXISTING AUTHORITY C94: KHAYELITSHA - MITCHELLS PLAIN ------FROM TAXI RANK IN KHAYLELITSHA, LEFT INTO SPINE ROAD, RIGHT INTO SWARTKLTP ROAD, INTO LUZUKO AND DRIFTSAND, INTO SWARTKLIP ROAD, RIGHT INTO IMPERIAL ROAD TO TOWN CENTRE MITCHELLS PLAIN AND RETURN ALONG THE SAME ROUTE SUBJECT TO THE CONDITION THAT NO PASSENGERS ARE PICKED UP AFTER LEAVING KHAYELITSHA ON FORWARD TRIP AND NO PASSENGERS TO BE DROPPED OFF BEFORE REACHING KHAYELITSHA. ADDITIONAL AUTHORITY _____ L80 KHAYELITSHA - WILLOWVALE _____ FROM TAXI RANK AT THE TREK GARAGE IN LANSDOWNE ROAD KHAYELITSHA, LEFT INTO MEW WAY, LEFT ONTO R300, ONTO N1 ALONG N1 TO BEAUFORT WEST, INTO DONKIN STREET, RIGHT INTO VOORTREKKER STREET, INTO R61, ALONG R61 TO ABERDEEN, LEFT ONTO R57 TO GRAAFF REINET, THEN ALONG THE R61 TO QUEENSTOWN, COFIMVABA, TSOMO, NGQAMAKHWE, BUTTERWORTH, IDUTYWA STRAIGHT TO WILLOWVALE AND RETURN. 537 KHAYELITSHA - EAST LONDON _____ FROM THE TREK GARAGE IN LANSDOWNE ROAD KHAYELITSHA, LEFT INTO MEW WAY, LEFT ONTO N2, LEFT ONTO R300, ONTO N1, ALONG N1 UNTIL BEAUFORT WEST, RIGHT TNTO R61, ALONG R61 TOWARDS GRAAFF REINETTE, TURN RIGHT TO PORT ELIZABETH, THROUGH JANSENVILLE, SOMERSET EAST, ADELAIDE, FORT BEAUFORT, MADALA, ALICE, KING WILLIAMS TOWN TO EAST LONDON AND RETURN ALONG THE SAME ROUTE. C38 KHAYELITSHA - QUEENSTOWN _____ FROM THE TAXI RANK AT THE TREK GARAGE IN LANSDOWNE ROAD KHAYELITSHA, LEFT INTO MEW WAY, LEFT ONTO R300, ONTO N1, ALONG N1 TO BEAUFORT WEST, INTO DONKIN STREET, RIGHT INTO VOORTREKKER STREET, INTO R61, ALONG R61 TO ABERDEEN, LEFT ONTO R57 TO GRAAFF REINET, THEN ALONG THE R61 TO QUEENSTOWN, RIGHT INTO ROBERTSON ROAD, RIGHT INTO CALDERWOOD STREET TO TAXI RANK IN CALDERWOOD STREET QUEENSTOWN AND RETURN ALONG THE SAME ROUTE. F55 KHAYELITSHA - KING WILLIAMSTOWN _____

FROM TAXI RANK AT THE TREK GARAGE IN KHAYELITSHA, INTO LANSDOWNE ROAD, LEFT INTO MEW WAY, RIGHT ONTO N2, ALONG N2 TO KING WILLIAMSTOWN AND RETURN ALONG THE SAME ROUTE. L79 KHAYELITSHA - LADY FRERE _____ FROM TAXI RANK AT THE TREK GARAGE IN LANSDOWNE ROAD KHAYELITSHA, LEFT INTO MEW WAY, LEFT ONTO R300, ONTO N1 ALONG N1 TO BEAUFORT WEST INTO DONKIN STREET, RIGHT INTO VOORTREKKER STREET, INTO R61, ALONG R61 TO ABERDEEN, LEFT ONTO R57 TO GRAAF REINET, THEN ALONG THE R61 TO QUEENSTOWN, STRAIGHT TO LADY FRERE AND RETURN THE SAME ROUTE. E9 KHAYELITSHA - EAST LONDON -------FROM TAXI RANK AT THE TREK GARAGE IN KHAYELITSHA, INTO LANSDOWNE ROAD, LEFT INTO MEW WAY, RIGHT ONTO N2, ALONG N2 TO KING WILLIAMSTOWN, ALONG N2 TO THE AMALINDA OFF-RAMP IN EAST LONDON, PROCEED ALONG THE OFF-RAMP TO THE STOP STREET, TURN RIGHT INTO VOORTREKKER ROAD AND PROCEED ALONG VOORTREKKER ROAD WHICH BECOMES AMALINDA MAIN ROAD TO THE FRERE HOSPITAL, TURN RIGHT INTO LENNOX ROAD AND PROCEED TO THE 4 WAY STOP AT THE ORIENTAL PLAZA, PROCEED ALONG MILNER ROAD TO THE STOP STREET, TURN RIGHT INTO ST. JOHN'S ROAD TO THE ROBOT, THEN TURN LEFT INTO NORTH WEST EXPRESS WAY, PROCEED ALONG NORTH WEST EXPRESS WAY WHICH BECOMES BUFFALO STREET, TURN INTO EAST LONDON TAXI CITY RANK AND RETURN. E98 KHAYELITSHA - UMTATA _____ FROM THE TAXI RANK AT THE TREK GARAGE IN LANSDOWNE ROAD KHAYELITSHA, LEFT INTO MEW WAY, LEFT ONTO R300, ONTO N1, ALONG N1 TO BEAUFORT WEST, INTO DONKIN STREET, RIGHT INTO VOORTREKKER STREET, INTO R61, ALONG R61 TO ABERDEEN, LEFT ONTO R57 TO GRAAFF REINET, THEN ALONG THE R61 TO QUEENSTOWN, RIGHT INTO ROBERTSON ROAD, RIGHT INTO CALDERWOOD STREET TO TAXI RANK IN CALDERWOOD STREET QUEENSTOWN, INTO R61 TO TAXI RANK IN UMTATA AND RETURN ALONG THE SAME ROUTE. 060 KHAYELITSHA - MDANTSANE FROM KHAYELITSHA LEFT INTO MEW WAY, LEFT ONTO R300, RIGHT ONTO N1 ALONG N1TO BEAUFORT WEST RIGHT ONTO R61 TO ABERDEEN, RIGHT ONTO R63 TO KEISKAMMAHOEK, PROCEED ALONG R352 TO TANDALA, LEFT ONTO N2 TO KING WILLIAMS TOWN, RIGHT INTO WELLINGTON STREET TO TAXI RANK IN KING WILLIAMS TOWN, MDANTSANE AND RETURN THE SAME ROUTE. 061 KHAYELITSHA - MDANTSANE _____ FROM KHAYELITSHA LEFT INTO MEW WAY, RIGHT ONTO N2, PAST SOMERSET WEST, GRABOUW, CALEDON, SWELLENDAM, RIVERSDALE, GEORGE, KNYSNA, HUMANSDORP, PORT ELIZABETH, GRAHAMSTOWN TO FISH RIVER NEAR PEDDIE AND RAY TO KING WILLIAMS TOWN MDANTSANE AND RETURN THE SAME ROUTE. E97 KHAYELITSHA - MDANTSANE _____

FROM TAXI RANK AT THE TREK GARAGE IN KHAYELITSHA, INTO LANSDOWNE ROAD, LEFT INTO MEW WAY, RIGHT ONTO N2, ALONG N2 TO PORT ELIZABETH, INTO R72, ALONG R72 TO TAXI RANK IN MDANTSANE AND RETURN ALONG THE SAME ROUTE SUBJECT TO THE CONDITION THAT ON THE FORWARD JOURNEY NO PASSENGERS ARE PICKED -UP AFTER LEAVING KHAYELITSHA AND ON THE RETURN JOURNEY NO PASSENGERS ARE DROPPED-OFF BEFORE REACHING KHAYELITSHA. M51 KHAYELITSHA - MATATIELE FROM TAXI RANK AT THE TREK GARAGE IN LANSDOWNE ROAD KHAYELITSHA, LEFT TNTO MEW-WAY, LEFT ONTO R300, ONTO N1 ALONG N1 TO BEAUFORT WEST, INTO DONKIN STREET, RIGHT INTO VOORTREKKER STREET, INTO R61 TO ABERDEEN, LEFT ONTO R57 TO GRAAF REINET, LEFT ONTO N10 TO MIDDELBURG, LEFT ONTO R58 TO STEYNSBURG, MOLTENO, DORDRECHT, ELLIOT, INDWE, MACLAER, MOUNT FLETCHER STRAIGHT TO MATATIELE AND RETURN THE SAME ROUTE. E20 KHAYELITSHA - TSOLO FROM TAXI RANK AT THE TREK GARAGE KHAYELITSHA, INTO LANSDOWNE ROAD, LEFT INTO MEW WAY, LEFT ONTO N2, ALONG N2, LEFT ONTO R300 TOWARDS N1, ONTO N1, ALONG N1 TO RICHMOND, RIGHT ONTO R398, ALONG R398 TO MIDDELBURG, ONTO R56, ALONG R56 TO INDWE, RIGHT ONTO R396, ALONG R396 TO TAXI RANK AT TSOLO AND RETURN ALONG THE SAME ROUTE. F61 KHAYELITSHA - TELLE BRIDGE -------FROM TAXI RANK AT TREK GARAGE IN LANSDOWNE ROAD KHAYELITSHA, LEFT INTO MEW WAY, LEFT ONTO N2, ALONG N2 TO R300, ONTO R300 TO N1, ONTO N1 TO COLESBERG, RIGHT ONTO R58 TO LADY GREY, RIGHT ONTO R393 TO STERKSPRUIT ONTO PALMIET ΑТ TELLE BRIDGE AND RETURN ALONG THE SAME ROUTE. KHAYELITSHA - EAST LONDON ------FROM KHAYELITSHA, LEFT ONTO R300, ONTO N1, ALONG N1, TO BEAUFORT WEST, RIGHT INTO R61 TOWARDS GRAAF REINET, PEASTON, THROUGH JANSENVILLE, SOMERSET, BISHO, MDANTSANE, EAST LONDON AND RETURN THE SAME ROUTE. KHAYELITSHA - JOHNANNESBURG _____ FROM KHAYELITSHA INTO MEW WAY, RIGHT INTO N2 LEFT TO R300 ONTO N1 ALONG N1TO LAINGSBURG, BEAUFORT WEST STRAIGHT INTO N1, THREE SISTER, TURN LEFT N12 VICTORIA WEST BRITSTOWN, HOPE TOWN, BLOEMHOF, KIMBERLEY, WARRENTON, HOPSTAD, VENTERSDORP, POTCHEFSTROOM, JOHANNESBURG AND RETURN. OP.8248207. (2) DE BRUYN FRANK HENRY FH ID NO 4501055496080. (3) DISTRICT: GANYESA. POSTAL ADDRESS: 25 16TH STREET, BISHOP LAVIS, BISHOP LAVIS, 7490. (4) NEW APPLICATION. (5) 1 X 10 PASSENGERS. (6) THE CONVEYANCE OF OTHER. (7) AUTHORITY: CHARTER SERVICE _____ FROM PICK UP POINTS WITHIN A RADIUS OF 30 KM FROM PLACE OF BUSINESS SITUATED AT 25, 16TH STREET, BISHOP LAVIS TO POINTS WITHIN THE WESTERN CAPE

AND RETURN. SCHOLAR SERVICE _____ FROM PLACE OF BUSINESS SITUATED AT 25, 16TH STREET, BISHOP LAVIS TO PICK UP SCHOLARS AT ELSIES, UITSIG, PAROW TO DIE HOERSKOOL PRESIDENT HIGH SCHOOL AND RETURN. TIMETABLE MORNING 06H30 - 09H00 AFTERNOON 12H00 - 16H00 OP.8248216. (2) JOHANNES MOGAMAT MAAN MM ID NO 6710075234086. (3) DISTRICT: KUILSRIVIER. POSTAL ADDRESS: 13 WEIN ROAD, SILVERSANDS, KUILSRIVER, 7580. (4) NEW APPLICATION. (5) 1 X 12 PASSENGERS. (6) THE CONVEYANCE OF OTHER. (7) AUTHORITY: SCHOLAR TRANSPORT _____ FROM PLACE OF RESIDENCE AT NO 13 WEIN ROAD SILVERSANDS 06H30 1ST PICK UP ΑТ 06H40 IN HINDLE PARK AND 2ND PICK UP IN BARDALE VILLAGE 06H50, THEN TO HIGHGATE 07H05 TO CAMELOT AT 07H15 FIND PICK UP POINT SUNBIRD PARK AT 07H25 THEN DRIVE TO DESTINATION POINTS DE KUILEN SECONDARY, DE KUILEN PRIMARY JUNIOR CAMPUS KUILSRIVER PRIMARY, SAREPTA SECONDARY, KALKFONTEIN PRIMARY, SAREPTA PRIMARY THEN RETURN TO PLACE OF RESIDENCEAT 08H10. LEAVE PLACE OF RESIDENCE AT 12H30 TO PICK UP LEARNERS AT ABOVE MENTIONED SCHOOLS AND RETURN TO PLACE OF RESIDENCE AT 15H30. OP.8248218. (2) JOHANNES MOGAMAT MAAN MM ID NO 6710075234086. (3) DISTRICT: STELLENBOSCH. POSTAL ADDRESS: 13 WEIN ROAD, SILVERSANDS, KUILSRIVER, 7580. (4) NEW APPLICATION. (5) 1 X 12 PASSENGERS. (6) THE CONVEYANCE OF OTHER. (7) AUTHORITY: SCHOLAR TRANSPORT _____ FROM PLACE OF RESIDENCE AT NO 13 WEIN ROAD SILVERSANDS 6H30 1ST PICK UP AΤ 6H40 IN HINDLE PARK 2ND PICK UP IN BARDALE VILLAGE 6H50 THEN TO HIGHGATE AΤ 7H05 TO CAMELOT 07H15 FINAL PICK UP POINT SUNIRD PARK AT 07H25 THEN DRIVE TO DESTINATION POINTS DE KUILEN SECONDARY, DE KUILEN PRIMARY JUNIOR CAMPUS, KUILSRIVER PRIMARY, KALKFONTEIN PRIMARY, SAREPTA SECONDARY SCHOOL, SAREPTA PRIMARY SCHOOL, THEN RETURN TO PLACE OF RESIDENCE AT 08H10. LEAVE PLACE OF RESIDENCE AT 12H30 TO PICK UP LEARNERS AT ABOVE MENTIONED SCHOOLS AND RETURN TO PLACE OF RESIDENCE AT 15H30. OP.8248220. (2) FILLIPPUS HIYOLWA H ID NO 6607125822086. (3) DISTRICT: SIMONSTAD. POSTAL ADDRESS: BOX 26689, HOUT BAY, 7806 C/O XOLISWA LAMANI NO 53 GREAT DUTCH STR, NYANGA, 7755. (4) NEW APPLICATION. (5) 1 X 22 PASSENGERS. (6) THE CONVEYANCE OF OTHER. (7) AUTHORITY: CHARTER SERVICE _____ FROM PICK UP POINTS SITUATED WITHIN A RADIUS OF 40 KM FROM PLACE OF BUSINESS SITUATED AT 7270 GONIWE AVENUE, HOUT BAY TO POINTS WITHIN THE

REPUBLIC OF SOUTH AFRICA AND RETURN.

OP.8248238. (2) SKOLO SOLANI ARMSTRONG SA ID NO 6209155778088. (3) DISTRICT: BELLVILLE. POSTAL ADDRESS: 9444 LOWER CROSS ROAD, PHILIPPI, MITCHELL'S PLAIN, 7784 C/O LUCAS SMILE 1297 NEW CROSSROADS, NYANGA, 7785. (4) ADDITIONAL AUTHORITY, PERMIT NO. 1787007/0 FROM SKOLO SOLANI ARMSTRONG SA (14 X PASSENGERS, DISTRICT: BELLVILLE). (5) 1 X 14 PASSENGERS. (6) THE CONVEYANCE OF TAXI PASSENGERS. (7) AUTHORITY: Permit No. 1787007/0 1 BELLVILLE - DURBANVILLE _____ FROM TAXI RANK AT BELLVILLE, LEFT INTO STATION ROAD, RIGHT INTO DURBAN ROAD WHICH BECOMES WILLIE VAN SCHOOR ROAD, LEFT INTO BILL BEZUIDENHOUT ROAD, RIGHT INTO TYGER VALLEY CENTRE, RIGHT INTO OLD OAK ROAD, LEFT INTO DURBANVILLE ROAD, RIGHT INTO WELLINGTON ROAD, LEFT INTO NEW STREET, RIGHT INTO DURBANVILLE TAXI RANK AND RETURN ALONG THE SAME ROUTE. 175 BELLVILLE - EVERSDAL _____ VANAF TAXI STAANPLEK TE BELLVILLE, IN CHARL MALANSTRAAT, REGS IN VOORTREKKERWEG, LINKS MET OU PAARLWEG, LINKS IN BILL BEZUIDENHOUT RYLAAN, REGS IN SUIKERBOSSIESTRAAT, LINKS IN OLD OAKWEG, REGS IN PANORAMAWEG, LINKS IN MOUNTAINVIEW, REGS IN EDELWEISSTRAAT, REGS IN KENDALWEG, REGS IN SONDAL OOR EVERSDALWEG IN MOPANIESTRAAT, LINKS IN BETHANIESTRAAT, REGS IN VYEBOOMSTRAAT EVERSDAL EN TERUG SOOS VOLG: REGS IN HEBRONSTRAAT, OOR EVERSDALWEG, IN CHANTELEUR OOR MOUNTAINVIEW IN PANORAMAWEG, OOR OLD OAKWEG, IN SONNEBLOMSTRAAT, LINKS IN BILL BEZUIDENHOUT RYLAAN, REGS IN OU PAARLWEG, REGS IN VOORTREKKERWEG, LINKS IN CHARL MALANSTRAAT NA STAANPLEK TE BELLVILLE SPOORWEGSTASIE. N88 BELLVILLE - WORCESTER FROM BELLVILLE INTERCHANGE, VOORTREKKER, RIGHT DURBAN ROAD VIA N1, PAARL, WORCESTER, ROBERTSON, MONTAGUE TO ASHTON TAXI RANK AND RETURN ALONG THE SAME ROUTE. J23 BELLVILLE - EAST LONDON _____ FROM BELLVILLE TAXI RANK INTO CHARL MALAN, RIGHT VOORTREKKER ROAD, RIGHT R300, LEFT N2, PROCEED ON N2 PAST SOMERST WEST, GRABOUW, CALEDON, RIVIERSONDEREND, RIVERSDAL, MOSSEL BAY, GEORGE, KNYSNA, PLETTENBERG BAY, HUMANSDORP, PORT ELIZABETH, GRAHAMSTOWN INTO R72, ALONG R72 TO TAXI RANK ΤN EAST LONDON AND RETURN ALONG THE SAME ROUTE. G30 BELLVILLE - UMTATA _____ VANAF TAXI STAANPLEK TE BELLVILLE, IN CHARL MALANSTRAAT, REGS IN VOORTREKKERSTRAAT, LINKS IN R300, REGS IN N1, LANGS N1 TOT BY BEAUFORT-WES, REGS IN R61, LANGS R61 TOT BY ABERDEEN, LINKS IN R57 TOT BY GRAAFF-REINET. REGS IN R62, IN R61 TOT BY TAXI STAANPLEK TE UMTATA EN TERUG OOR DIESELFDE ROETE. K57 BELLVILLE - LOWER CROSS ROADS _____

FROM TAXI RANK AT BELLVILLE, RIGHT INTO CHARL MALAN STREET, RIGHT INTO BELRAIL ROAD RIGHT INTO MODDERDAM ROAD, LEFT INTO BORCHARDS QUARRY ROAD, RIGHT INTO NY108, LEFT INTO OWEN ROAD, LEFT INTO M5 DRIVE PROCEED TO PHILLIP NGULUBE ROAD, LEFT SYMPHONY ROAD, PROCEED RIGHT STOCK ROAD, LEFT

RETURN.

NGWEBEBA ROAD AND RETURN THE SAME ROUTE. ADDITIONAL AUTHORITY _____ 601 BELLVILLE - WELGEMOED _____ FROM TAXI RANK AT BELLVILLE, INTO STATION ROAD, RIGHT INTO DURBAN ROAD, LEFT INTO AJ WEST ROAD, LEFT INTO MARKET STREET, RIGHT INTO LANDROS STREET, LEFT INTO VOORTREKKER ROAD, RIGHT INTO LINCOLN AVE, LEFT INTO FRANS CONRADIE DRIVE, RIGHT INTO MIKE PIENAAR DRIVE, LEFT AT KARL BREMER TO DROP-OFF AND PICK-UP, LEFT INTO MIKE PIENAAR, INTO JIP DE JAGER DRIVE, RIGHT INTO VAN RIEBEECKHOF ROAD TO WELGEDACHT, WELGEMOED TO DROP-OFF AND PICK-UP ONLY AND RETURN ALONG THE SAME ROUTE. 602 BELLVILLE - WELGEMOED -------FROM TAXI RANK AT BELLVILLE, INTO STATION ROAD, RIGHT INTO DURBAN ROAD, LEFT INTO AJ WEST ROAD, LEFT INTO MARKET STREET, RIGHT INTO LANDROS STREET. LEFT INTO VOORTREKKER ROAD, RIGHT INTO LINCOLN AVE, LEFT INTO HENDRIK VERVOED ROAD, RIGHT INTO JIP DE JAGER DRIVE, RIGHT INTO VAN RIEBEECKHOF ROAD TO WELGEDACHT, WELGEMOED TO DROP-OFF AND PICK-UP ONLY AND RETURN ALONG THE SAME ROUTE. H56 BELLVILLE - HERMANUS -----FROM TAXI RANK AT BELLVILLE CHARL MALAN STREET RIGHT INTO VOORTREKKER STREET RIGHT INTO R300 LEFT INTO N2 ALONG N2 TO SOMERSET WEST, GRABOUW, BOTRIVER LEFT INTO HAWSTON, ZWELIHLENA HERMANUS TAXI RANK AND RETURN ALONG THE SAME ROUTE. A76 TYGERVALLEY SHOPPING CENTRE BELLVILLE - BELLVILLE _____ FROM TYGERVALLEY SHOPPING CENTRE BELLVILLE, INTO BILL BEZUIDENHOUT AVE, RIGHT INTO DURBAN ROAD, LEFT INTO STATION ROAD TO TAXI FACILITY AT BELLVILLE AND RETURN ALONG THE SAME ROUTE. A79 TYGERVALLEY SHOPPING CENTRE BELLVILLE - DURBANVILLE _____ FROM TYGERVALLEY SHOPPING CENTRE BELLVILLE, LEFT INTO DURBAN ROAD, RIGHT INTO WELLINGTON ROAD TO TAXI RANK AT DURBANVILLE AND RETURN ALONG THE SAME ROUTE. N73 BELLVILLE - DU NOON _____ FROM BELLVILLE TAXI RANK INTO CHARL MALAN LEFT INTO VOORTREKKER RIGHT TNTO DURBAN ROAD INTO FRANS CONRADIE INTO MCINTYRE, INTO PLATTEKLOOF ROAD INTO POTSDAM INTO DU NOON TAXI RANK AND RETURN ALONG THE SAME ROUTE. OP.8248253. (2) HANSE ADRIAN WILLIAM AW ID NO 8203045446087. (3) DISTRICT: STRAND. POSTAL ADDRESS: MACASSAR MACASSAR, 7700. (4) NEW APPLICATION. (5) 1 X 16 PASSENGERS. (6) THE CONVEYANCE OF OTHER. (7) AUTHORITY: CHARTER SERVICE _____ FROM PICK UP POINTS SITUATED WITHIN A RADIUS OF 35 KM FROM PLACE OF BUSINESS SITUATED AT 25 MANN STREET, MACASSAR TO POINTS WITHIN THE RSA AND OP.8248254. (2) MASIMILA ELSIE DENISE ED ID NO 7302220888088. (3) DISTRICT: STRAND. POSTAL ADDRESS: ERF 27543, WALLACEDENE, KRAAIFONTEIN, 7870. (4) NEW APPLICATION. (5) 1 X 16 PASSENGERS. (6) THE CONVEYANCE OF OTHER. (7) AUTHORITY: CHARTER SERVICE _____ FROM PICK UP POINTS SITUATED WITHIN A RADIUS OF 35 KM FROM PLACE OF BUSINESS SITUATED AT 15 DANIEL STREET, MACASSAR TO POINTS WITHIN THE R.S.A AND RETURN. OP.8248255. (2) JEHOMA DENZIL ID NO 7202285254087. (3) DISTRICT: SIMONSTAD. POSTAL ADDRESS: 88 CARNATION ROAD, OCEAN VIEW, OCEAN VIEW, 7975. (4) NEW APPLICATION. (5) 1 X 6 PASSENGERS. (6) THE CONVEYANCE OF OTHER. (7) AUTHORITY: TOURIST SERVICE _____ FROM PLACE OF BUSINESS SITUATED AT NO 88 CARNATION ROAD OCEAN VIEW 7977 WITHIN A RADIUS OF 30KM TO THE WESTERN CAPE PROVINCE AND RETURN. OP.8248257. (2) EVERTSE ANTHONY RONALD AR ID NO 8304065278085. (3) DISTRICT: MOSSELBAAI. POSTAL ADDRESS: SILVERDON HOF, GROOT BRAKRIVER, GROOT BRAKRIVER, 6525 C/O MASI TAXI ASSOCIATION FISH HOEK P O BOX 1400, MASIPHUMELELE, FISH HOEK, 7974. (4) NEW APPLICATION. (5) 1 X 16 PASSENGERS. (6) THE CONVEYANCE OF OTHER. (7) AUTHORITY: CHARTER SERVICE _____ FROM PICK UP POINTS SITUATED WITHIN A RADIUS OF 35 KM FROM PLACE OF BUSINESS SITUATED AT NO 2B ERASMUS STREET, SILVERDON HOF, GROOTBRAK RIVIER TO POINTS WITHIN THE RSA AND RETURN. OP.8248261. (2) CAKASAYO BONILE B ID NO 6608095702084. (3) DISTRICT: KUILSRIVIER. POSTAL ADDRESS: DAIRYBELLE HOSTEL ROOM 28, NY119, GUGULETU, 7750. (4) NEW APPLICATION. (5) 1 X 15 PASSENGERS. (6) THE CONVEYANCE OF TAXI PASSENGERS. (7) AUTHORITY: M8 DELFT SOUTH - EPPING _____ FROM TAXI RANK AT DELFT SOUTH VIA DELFT MAIN ROAD INTO STELLENBOSCH ARTERIAL ROAD, INTO MODDERDAM ROAD INTO 35TH STREET INTO, OWEN ROAD, INTO CARRIER WAY, INTO BOFORS CIRCLE TWO BONTEHEUWEL STATION, INTO BOFORS CIRCLE INTO EPPING TO RANK AT BONTEHEUWEL STATION ON EPPING SIDE AND RETURN ALONG THE SAME ROUTE. OP.8248280. (2) LESETLA MATSEPILE ENESTINA ME ID NO 6409080641084. (3) DISTRICT: BELLVILLE. POSTAL ADDRESS: 21109 MONGNDIA STREET, BLOEKOMBOS, KRAAIFONTEIN, 7570 C/O MASI TAXI ASSOCIATION FISH HOEK P O BOX 1400, MASIPHUMELELE, FISH HOEK, 7974. (4) NEW APPLICATION. (5) 1 X 16 PASSENGERS. (6) THE CONVEYANCE OF OTHER. (7) AUTHORITY: CHARTER SERVICE FROM PICK UP POINTS SITUATED WITHIN A RADIUS OF 35 KM FROM PLACE OF BUSINESS SITUATED AT 21109 MONGONDLA STREET, BLOEKOMBOS TO POINTS WITHIN THE RSA AND RETURN. OP.8248285. (2) MAHLALA NANZIWE N ID NO 7504110449083. (3) DISTRICT: SIMONSTAD. POSTAL ADDRESS: 1709 MLOKOTI STREET, FISH HOEK, 7975 C/O MASI

TAXI ASSOCIATION FISH HOEK P O BOX 1400, MASIPHUMELELE, FISH HOEK, 7974. (4) NEW APPLICATION. (5) 1 X 15 PASSENGERS. (6) THE CONVEYANCE OF TAXI PASSENGERS. (7) AUTHORITY: L4.MASIPHUMELELE - NOORDHOEK _____ FROM TAXI RANK IN MASIPHUMELELE INTO POKELA ROAD, LEFT INTO KOMMETJIE ROAD, LEFT AT OU KAAPSE WAY, LEFT INTO DULIER ROAD AT TAXI RANK LONG BEACH MALL VIA NOORDHOEK ALONG NOORDHOEK MAIN ROAD TO INTERSECTION OF MAIN ROAD AND OU KAAPSE WAY, NOORDHOEK AND RETURN. E14.MASIPHUMELELE - FISH HOEK FROM TAXI RANK IN MASIPHUMELELE, INTO POKELA ROAD, LEFT INTO KOMMETJIE ROAD, LEFT INTO MAIN ROAD FISH HOEK, RIGHT INTO DE WAAL ROAD, INTO TAXI RANK AT FISH HOEK AND RETURN AS FOLLOWS: INTO STATION ROAD, LEFT INTO MATN ROAD, RIGHT INTO KOMMETJIE ROAD, RIGHT INTO POKELA ROAD TO TAXI RANK IN MASIPHUMELELE. J99.MASIPHUMELELE - SIMON'S TOWN ------FROM MASIPHUMELELE TAXI RANK, TURN LEFT KOMMETJIE ROAD ROBOT RIGHT INTO SIMON'S TOWN MAIN ROAD, RIGHT INTO GLEN ROAD JOIN DAGAMA PARK ROAD TO DAGAMA PARK, FIRST AVENUE STRAIGHT TO 14TH AVENUE, RETURN TO DAGAMA PARK ROAD, GLEN ROAD, RIGHT INTO SIMON'S TOWN MAIN ROAD THROUGH TO SIMON'S TOWN STRAIGHT TO SEAFORTH ALONG MAIN ROAD INTO IXIA CRESCENT MURDOCK VALLEY, STRAIGHT TO MILLERSPOINT SMITH WINKELS BAY AND RETURN VIA RED HILL BACK ΤO MASIPHUMELELE. L56.MASIPHUMELELE - KOMMETJIE FROM TAXI RANK MASIPHUMELELE, RIGHT INTO KOMMETJIE ROAD TO KOMMETJIE MAIN ROAD, LEFT INTO KIRSTEN LAAN, RIGHT INTO TEUBES ROAD JOIN KOMMETJIE MAIN ROAD AND RETURN VIA SCHABROUGH TO MASIPHUMELELE. F98.MASIPHUMELELE - FORT BEAUFORT ------FROM TAXI RANK IN MASIPHUMELELE, INTO POKALA ROAD, LEFT INTO KOMMETJIE ROAD, LEFT INTO MAIN ROAD FISH HOEK, ALONG MAIN ROAD TO MUIZENBERG, RIGHT INTO R310, LEFT INTO PRINCE GEORGE DRIVE, ONTO M5, RIGHT ONTO NI. ALONG NI TO BEAUFORT WEST, RIGHT ONTO R61 TO ABERDEEN, ONTO N9 TO GRAAF-REINET, RIGHT ONTO R63 TO MAIN ROAD FORT BEAUFORT, LEFT INTO TAXI RANK AT FORT BEAUFORT AND RETURN ALONG THE SAME ROUTE. J75.MASIPHUMELELE - COFIMVABA _____ FROM MASIPHUMELELE TAXI RANK IN POKELA ROAD, LEFT INTO KOMMETJIE ROAD, LEFT INTO MAIN ROAD, FISH HOEK TO MUIZENBERG MAIN ROAD, RIGHT INTO R310, MUIZENBERG, LEFT INTO PRINCE GEORGE DRIVE INTO M5, RIGHT INTO N1 TO BEAUFORT WEST, RIGHT INTO R61 TO ABERDEEN TO N9 TO GRAAFF-REINET, RIGHT INTO R61 TO CRADOCK TO COFIMVABA, LEFT INTO TAXIR ANK COFIMVABA AND RETURN VIA THE SAME ROUTE. Q13.MASIPHUMELELE - IDUTYWA _____. FROM MASIPHUMELELE TAXI RANK IN POLEKA ROAD, LEFT INTO KOMMETJIE

ROAD, LEFT INTO MAIN ROAD, FISH HOEK, TO MUIZENBERG, MAIN RAOD, RIGHT INTO R310, MUIZENBERG, LEFT INTO PRINCE GEORGE DRIVE INTO M5, RIGHT INTO N1 TO BEAUFORT WEST, RIGHT INTO R61 TO ABERDEEN TO N9 TO GRAAFF REINET , RIGHT INTO R61 TO CRADOCK, QUEENSTOWN, LEFT INTO TAXI RANK IN COFIMVABA LEFT TO TSOMO INTO NGQAMAKWE, PASS GCUWA TO THE TAXI RANK AT IDUTYWA AND RETURN ALONG THE SAME ROUTE. OP.8248286. (2) MGWALI ZAMA ELVIS ZE ID NO 5105235242080. (3) DISTRICT: SIMONSTAD. POSTAL ADDRESS: 1569 MASEMOLA ROAD, MASIPHUMELELE, FISHHOEK, 7975 C/O MASI TAXI ASSOCIATION FISH HOEK P O BOX 1400, MASIPHUMELELE, FISH HOEK, 7974. (4) NEW APPLICATION. (5) 1 X 15 PASSENGERS. (6) THE CONVEYANCE OF TAXI PASSENGERS. (7) AUTHORITY: L4.MASIPHUMELELE - NOORDHOEK _____ FROM TAXI RANK IN MASIPHUMELELE INTO POKELA ROAD, LEFT INTO KOMMETJIE ROAD. LEFT AT OU KAAPSE WAY, LEFT INTO DULIER ROAD AT TAXI RANK LONG BEACH MALL VIA NOORDHOEK ALONG NOORDHOEK MAIN ROAD TO INTERSECTION OF MAIN ROAD AND OU KAAPSE WAY, NOORDHOEK AND RETURN. E14.MASIPHUMELELE - FISH HOEK _____ FROM TAXI RANK IN MASIPHUMELELE, INTO POKELA ROAD, LEFT INTO KOMMETJIE ROAD, LEFT INTO MAIN ROAD FISH HOEK, RIGHT INTO DE WAAL ROAD, INTO TAXI RANK AT FISH HOEK AND RETURN AS FOLLOWS: INTO STATION ROAD, LEFT INTO MAIN ROAD, RIGHT INTO KOMMETJIE ROAD, RIGHT INTO POKELA ROAD TO TAXI RANK IN MASIPHUMELELE. J99.MASIPHUMELELE - SIMON'S TOWN _____ FROM MASIPHUMELELE TAXI RANK, TURN LEFT KOMMETJIE ROAD ROBOT RIGHT INTO SIMON'S TOWN MAIN ROAD, RIGHT INTO GLEN ROAD JOIN DAGAMA PARK ROAD TO DAGAMA PARK, FIRST AVENUE STRAIGHT TO 14TH AVENUE, RETURN TO DAGAMA PARK ROAD, GLEN ROAD, RIGHT INTO SIMON'S TOWN MAIN ROAD THROUGH TO SIMON'S TOWN STRAIGHT TO SEAFORTH ALONG MAIN ROAD INTO IXIA CRESCENT MURDOCK VALLEY, STRAIGHT TO MILLERSPOINT SMITH WINKELS BAY AND RETURN VIA RED HILL BACK ΤO MASIPHUMELELE. L56.MASIPHUMELELE - KOMMETJIE _____ FROM TAXI RANK MASIPHUMELELE, RIGHT INTO KOMMETJIE ROAD TO KOMMETJIE MAIN ROAD, LEFT INTO KIRSTEN LAAN, RIGHT INTO TEUBES ROAD JOIN KOMMETJIE MAIN ROAD AND RETURN VIA SCHABROUGH TO MASIPHUMELELE. F98.MASIPHUMELELE - FORT BEAUFORT ------FROM TAXI RANK IN MASIPHUMELELE, INTO POKALA ROAD, LEFT INTO KOMMETJIE ROAD. LEFT INTO MAIN ROAD FISH HOEK, ALONG MAIN ROAD TO MUIZENBERG, RIGHT INTO R310, LEFT INTO PRINCE GEORGE DRIVE, ONTO M5, RIGHT ONTO NI. ALONG NI TO BEAUFORT WEST, RIGHT ONTO R61 TO ABERDEEN, ONTO N9 TO GRAAF-REINET, RIGHT ONTO R63 TO MAIN ROAD FORT BEAUFORT, LEFT INTO TAXI RANK AT FORT BEAUFORT AND RETURN ALONG THE SAME ROUTE. J75.MASIPHUMELELE - COFIMVABA _____

FROM MASIPHUMELELE TAXI RANK IN POKELA ROAD, LEFT INTO KOMMETJIE ROAD, LEFT INTO MAIN ROAD, FISH HOEK TO MUIZENBERG MAIN ROAD, RIGHT INTO R310, MUIZENBERG, LEFT INTO PRINCE GEORGE DRIVE INTO M5, RIGHT INTO N1 TO BEAUFORT WEST, RIGHT INTO R61 TO ABERDEEN TO N9 TO GRAAFF-REINET, RIGHT INTO R61 TO CRADOCK TO COFIMVABA, LEFT INTO TAXIR ANK COFIMVABA AND RETURN VIA THE SAME ROUTE. Q13.MASIPHUMELELE - IDUTYWA -----FROM MASIPHUMELELE TAXI RANK IN POLEKA ROAD, LEFT INTO KOMMETJIE ROAD, LEFT INTO MAIN ROAD, FISH HOEK, TO MUIZENBERG, MAIN RAOD, RIGHT INTO R310, MUIZENBERG, LEFT INTO PRINCE GEORGE DRIVE INTO M5, RIGHT INTO N1 TO BEAUFORT WEST, RIGHT INTO R61 TO ABERDEEN TO N9 ТО GRAAFF REINET , RIGHT INTO R61 TO CRADOCK, QUEENSTOWN, LEFT TNTO TAXT RANK IN COFIMVABA LEFT TO TSOMO INTO NGOAMAKWE, PASS GCUWA TO THE TAXI RANK AT IDUTYWA AND RETURN ALONG THE SAME ROUTE. OP.8248287. (2) MBEDE MNCEDISI M ID NO 7406125829087. (3) DISTRICT: SIMONSTAD. POSTAL ADDRESS: 3213 MASEMOLA STREET, MASIPHUMELELE, FISH HOEK, 7975 C/O MASI TAXI ASSOCIATION FISH HOEK P O BOX 1400, MASIPHUMELELE, FISH HOEK, 7974. (4) NEW APPLICATION. (5) 1 X 15 PASSENGERS. (6) THE CONVEYANCE OF TAXI PASSENGERS. (7) AUTHORITY: L4.MASIPHUMELELE - NOORDHOEK _____ FROM TAXI RANK IN MASIPHUMELELE INTO POKELA ROAD, LEFT INTO KOMMETJIE ROAD, LEFT AT OU KAAPSE WAY, LEFT INTO DULIER ROAD AT TAXI RANK LONG BEACH MALL VIA NOORDHOEK ALONG NOORDHOEK MAIN ROAD TO INTERSECTION OF MAIN ROAD AND OU KAAPSE WAY, NOORDHOEK AND RETURN. E14.MASIPHUMELELE - FISH HOEK ------FROM TAXI RANK IN MASIPHUMELELE, INTO POKELA ROAD, LEFT INTO KOMMETJIE ROAD, LEFT INTO MAIN ROAD FISH HOEK, RIGHT INTO DE WAAL ROAD, INTO TAXI RANK AT FISH HOEK AND RETURN AS FOLLOWS: INTO STATION ROAD, LEFT INTO MATN ROAD, RIGHT INTO KOMMETJIE ROAD, RIGHT INTO POKELA ROAD TO TAXI RANK IN MASIPHUMELELE. J99.MASIPHUMELELE - SIMON'S TOWN _____. FROM MASIPHUMELELE TAXI RANK, TURN LEFT KOMMETJIE ROAD ROBOT RIGHT INTO SIMON'S TOWN MAIN ROAD, RIGHT INTO GLEN ROAD JOIN DAGAMA PARK ROAD TO DAGAMA PARK, FIRST AVENUE STRAIGHT TO 14TH AVENUE, RETURN TO DAGAMA PARK ROAD, GLEN ROAD, RIGHT INTO SIMON'S TOWN MAIN ROAD THROUGH TO SIMON'S TOWN STRAIGHT TO SEAFORTH ALONG MAIN ROAD INTO IXIA CRESCENT MURDOCK VALLEY, STRAIGHT TO MILLERSPOINT SMITH WINKELS BAY AND RETURN VIA RED HILL BACK ΤO MASIPHUMELELE. L56.MASIPHUMELELE - KOMMETJIE FROM TAXI RANK MASIPHUMELELE, RIGHT INTO KOMMETJIE ROAD TO KOMMETJIE MAIN ROAD, LEFT INTO KIRSTEN LAAN, RIGHT INTO TEUBES ROAD JOIN KOMMETJIE MAIN

ROAD AND RETURN VIA SCHABROUGH TO MASIPHUMELELE.

F98.MASIPHUMELELE - FORT BEAUFORT _____ FROM TAXI RANK IN MASIPHUMELELE, INTO POKALA ROAD, LEFT INTO KOMMETJIE ROAD, LEFT INTO MAIN ROAD FISH HOEK, ALONG MAIN ROAD TO MUIZENBERG, RIGHT INTO R310, LEFT INTO PRINCE GEORGE DRIVE, ONTO M5, RIGHT ONTO NI. ALONG NI TO BEAUFORT WEST, RIGHT ONTO R61 TO ABERDEEN, ONTO N9 TO GRAAF-REINET, RIGHT ONTO R63 TO MAIN ROAD FORT BEAUFORT, LEFT INTO TAXI RANK AT FORT BEAUFORT AND RETURN ALONG THE SAME ROUTE. J75.MASIPHUMELELE - COFIMVABA ------FROM MASIPHUMELELE TAXI RANK IN POKELA ROAD, LEFT INTO KOMMETJIE ROAD, LEFT INTO MAIN ROAD, FISH HOEK TO MUIZENBERG MAIN ROAD, RIGHT INTO R310, MUIZENBERG, LEFT INTO PRINCE GEORGE DRIVE INTO M5, RIGHT INTO N1 TO BEAUFORT WEST, RIGHT INTO R61 TO ABERDEEN TO N9 TO GRAAFF-REINET, RIGHT INTO R61 TO CRADOCK TO COFIMVABA, LEFT INTO TAXIR ANK COFIMVABA AND RETURN VIA THE SAME ROUTE. Q13.MASIPHUMELELE - IDUTYWA _____ FROM MASIPHUMELELE TAXI RANK IN POLEKA ROAD, LEFT INTO KOMMETJIE ROAD, LEFT INTO MAIN ROAD, FISH HOEK, TO MUIZENBERG, MAIN RAOD, RIGHT INTO R310, MUIZENBERG, LEFT INTO PRINCE GEORGE DRIVE INTO M5, RIGHT INTO N1 TO BEAUFORT WEST, RIGHT INTO R61 TO ABERDEEN TO N9 ΤO GRAAFF REINET , RIGHT INTO R61 TO CRADOCK, QUEENSTOWN, LEFT TNTO TAXT RANK IN COFIMVABA LEFT TO TSOMO INTO NGQAMAKWE, PASS GCUWA TO THE TAXI RANK AT IDUTYWA AND RETURN ALONG THE SAME ROUTE. OP.8248288. (2) JEZILE LUNGILE L ID NO 7003215776086. (3) DISTRICT: SIMONSTAD. POSTAL ADDRESS: 2906 KOLOBE ROAD, MASIPHUMELELE, FISH HOEK, 7975 C/O MASI TAXI ASSOCIATION FISH HOEK P O BOX 1400, MASIPHUMELELE, FISH HOEK, 7974. (4) NEW APPLICATION. (5) 1 X 15 PASSENGERS. (6) THE CONVEYANCE OF TAXI PASSENGERS. (7) AUTHORITY: L4.MASIPHUMELELE - NOORDHOEK _____ FROM TAXI RANK IN MASIPHUMELELE INTO POKELA ROAD, LEFT INTO KOMMETJIE ROAD, LEFT AT OU KAAPSE WAY, LEFT INTO DULIER ROAD AT TAXI RANK LONG BEACH MALL VIA NOORDHOEK ALONG NOORDHOEK MAIN ROAD TO INTERSECTION OF MAIN ROAD AND OU KAAPSE WAY, NOORDHOEK AND RETURN. E14.MASIPHUMELELE - FISH HOEK _____ FROM TAXI RANK IN MASIPHUMELELE, INTO POKELA ROAD, LEFT INTO KOMMETJIE ROAD, LEFT INTO MAIN ROAD FISH HOEK, RIGHT INTO DE WAAL ROAD, INTO TAXI RANK AT FISH HOEK AND RETURN AS FOLLOWS: INTO STATION ROAD, LEFT INTO MAIN ROAD, RIGHT INTO KOMMETJIE ROAD, RIGHT INTO POKELA ROAD TO TAXI RANK IN MASIPHUMELELE. J99.MASIPHUMELELE - SIMON'S TOWN FROM MASIPHUMELELE TAXI RANK, TURN LEFT KOMMETJIE ROAD ROBOT RIGHT INTO

SIMON'S TOWN MAIN ROAD, RIGHT INTO GLEN ROAD JOIN DAGAMA PARK ROAD TO DAGAMA PARK, FIRST AVENUE STRAIGHT TO 14TH AVENUE, RETURN TO DAGAMA PARK

ROAD, GLEN ROAD, RIGHT INTO SIMON'S TOWN MAIN ROAD THROUGH TO SIMON'S TOWN STRAIGHT TO SEAFORTH ALONG MAIN ROAD INTO IXIA CRESCENT MURDOCK VALLEY, STRAIGHT TO MILLERSPOINT SMITH WINKELS BAY AND RETURN VIA RED HILL BACK ТO MASIPHUMELELE. L56.MASIPHUMELELE - KOMMETJIE _____ FROM TAXI RANK MASIPHUMELELE, RIGHT INTO KOMMETJIE ROAD TO KOMMETJIE MAIN ROAD, LEFT INTO KIRSTEN LAAN, RIGHT INTO TEUBES ROAD JOIN KOMMETJIE MAIN ROAD AND RETURN VIA SCHABROUGH TO MASIPHUMELELE. F98.MASIPHUMELELE - FORT BEAUFORT _____ FROM TAXI RANK IN MASIPHUMELELE, INTO POKALA ROAD, LEFT INTO KOMMETJIE ROAD, LEFT INTO MAIN ROAD FISH HOEK, ALONG MAIN ROAD TO MUIZENBERG, RIGHT INTO R310, LEFT INTO PRINCE GEORGE DRIVE, ONTO M5, RIGHT ONTO NI. ALONG NI TO BEAUFORT WEST, RIGHT ONTO R61 TO ABERDEEN, ONTO N9 TO GRAAF-REINET, RIGHT ONTO R63 TO MAIN ROAD FORT BEAUFORT, LEFT INTO TAXI RANK AT FORT BEAUFORT AND RETURN ALONG THE SAME ROUTE. J75.MASIPHUMELELE - COFIMVABA _____ FROM MASIPHUMELELE TAXI RANK IN POKELA ROAD, LEFT INTO KOMMETJIE ROAD, LEFT INTO MAIN ROAD, FISH HOEK TO MUIZENBERG MAIN ROAD, RIGHT INTO R310, MUIZENBERG, LEFT INTO PRINCE GEORGE DRIVE INTO M5, RIGHT INTO N1 TO BEAUFORT WEST, RIGHT INTO R61 TO ABERDEEN TO N9 TO GRAAFF-REINET, RIGHT INTO R61 TO CRADOCK TO COFIMVABA, LEFT INTO TAXIR ANK COFIMVABA AND RETURN VIA THE SAME ROUTE. Q13.MASIPHUMELELE - IDUTYWA _____ FROM MASIPHUMELELE TAXI RANK IN POLEKA ROAD, LEFT INTO KOMMETJIE ROAD, LEFT INTO MAIN ROAD, FISH HOEK, TO MUIZENBERG, MAIN RAOD, RIGHT INTO R310, MUIZENBERG, LEFT INTO PRINCE GEORGE DRIVE INTO M5, RIGHT INTO N1 TO BEAUFORT WEST, RIGHT INTO R61 TO ABERDEEN TO N9 TO GRAAFF REINET , RIGHT INTO R61 TO CRADOCK, QUEENSTOWN, LEFT INTO TAXT RANK IN COFIMVABA LEFT TO TSOMO INTO NGQAMAKWE, PASS GCUWA TO THE TAXI RANK AT IDUTYWA AND RETURN ALONG THE SAME ROUTE. OP.8248289. (2) NGELAKHE MATHEMBA M ID NO 7206067207080. (3) DISTRICT: SIMONSTAD. POSTAL ADDRESS: 1782 SITE 5, NTANTALA ROAD, FISH HOEK, 7975 C/O MASI TAXI ASSOCIATION FISH HOEK P O BOX 1400, MASIPHUMELELE, FISH HOEK, 7974. (4) NEW APPLICATION. (5) 1 X 15 PASSENGERS. (6) THE CONVEYANCE OF TAXI PASSENGERS. (7) AUTHORITY: L4.MASIPHUMELELE - NOORDHOEK _____ FROM TAXI RANK IN MASIPHUMELELE INTO POKELA ROAD, LEFT INTO KOMMETJIE ROAD. LEFT AT OU KAAPSE WAY, LEFT INTO DULIER ROAD AT TAXI RANK LONG BEACH MALL VIA NOORDHOEK ALONG NOORDHOEK MAIN ROAD TO INTERSECTION OF MAIN ROAD AND OU KAAPSE WAY, NOORDHOEK AND RETURN. E14.MASIPHUMELELE - FISH HOEK _____


FROM TAXI RANK IN MASIPHUMELELE, INTO POKELA ROAD, LEFT INTO KOMMETJIE ROAD, LEFT INTO MAIN ROAD FISH HOEK, RIGHT INTO DE WAAL ROAD, INTO TAXI RANK AT FISH HOEK AND RETURN AS FOLLOWS: INTO STATION ROAD, LEFT INTO MAIN ROAD, RIGHT INTO KOMMETJIE ROAD, RIGHT INTO POKELA ROAD TO TAXI RANK IN MASIPHUMELELE. J99.MASIPHUMELELE - SIMON'S TOWN _____ FROM MASIPHUMELELE TAXI RANK, TURN LEFT KOMMETJIE ROAD ROBOT RIGHT INTO SIMON'S TOWN MAIN ROAD, RIGHT INTO GLEN ROAD JOIN DAGAMA PARK ROAD TO DAGAMA PARK, FIRST AVENUE STRAIGHT TO 14TH AVENUE, RETURN TO DAGAMA PARK ROAD, GLEN ROAD, RIGHT INTO SIMON'S TOWN MAIN ROAD THROUGH TO SIMON'S TOWN STRAIGHT TO SEAFORTH ALONG MAIN ROAD INTO IXIA CRESCENT MURDOCK VALLEY, STRAIGHT TO MILLERSPOINT SMITH WINKELS BAY AND RETURN VIA RED HILL BACK ТO MASIPHUMELELE. L56.MASIPHUMELELE - KOMMETJIE _____ FROM TAXI RANK MASIPHUMELELE, RIGHT INTO KOMMETJIE ROAD TO KOMMETJIE MAIN ROAD, LEFT INTO KIRSTEN LAAN, RIGHT INTO TEUBES ROAD JOIN KOMMETJIE MAIN ROAD AND RETURN VIA SCHABROUGH TO MASIPHUMELELE. F98.MASIPHUMELELE - FORT BEAUFORT ------FROM TAXI RANK IN MASIPHUMELELE, INTO POKALA ROAD, LEFT INTO KOMMETJIE ROAD, LEFT INTO MAIN ROAD FISH HOEK, ALONG MAIN ROAD TO MUIZENBERG, RIGHT INTO R310, LEFT INTO PRINCE GEORGE DRIVE, ONTO M5, RIGHT ONTO NI. ALONG NI TO BEAUFORT WEST, RIGHT ONTO R61 TO ABERDEEN, ONTO N9 TO GRAAF-REINET, RIGHT ONTO R63 TO MAIN ROAD FORT BEAUFORT, LEFT INTO TAXI RANK AT FORT BEAUFORT AND RETURN ALONG THE SAME ROUTE. J75.MASIPHUMELELE - COFIMVABA ______ FROM MASIPHUMELELE TAXI RANK IN POKELA ROAD, LEFT INTO KOMMETJIE ROAD, LEFT INTO MAIN ROAD, FISH HOEK TO MUIZENBERG MAIN ROAD, RIGHT INTO R310, MUIZENBERG, LEFT INTO PRINCE GEORGE DRIVE INTO M5, RIGHT INTO N1 TO BEAUFORT WEST, RIGHT INTO R61 TO ABERDEEN TO N9 TO GRAAFF-REINET, RIGHT INTO R61 TO CRADOCK TO COFIMVABA, LEFT INTO TAXIR ANK COFIMVABA AND RETURN VIA THE SAME ROUTE. Q13.MASIPHUMELELE - IDUTYWA ------FROM MASIPHUMELELE TAXI RANK IN POLEKA ROAD, LEFT INTO KOMMETJIE ROAD, LEFT INTO MAIN ROAD, FISH HOEK, TO MUIZENBERG, MAIN RAOD, RIGHT INTO R310, MUIZENBERG, LEFT INTO PRINCE GEORGE DRIVE INTO M5, RIGHT INTO N1 TO BEAUFORT WEST, RIGHT INTO R61 TO ABERDEEN TO N9 ТО GRAAFF REINET , RIGHT INTO R61 TO CRADOCK, QUEENSTOWN, LEFT INTO TAXI RANK IN COFIMVABA LEFT TO TSOMO INTO NGOAMAKWE, PASS GCUWA TO THE TAXI RANK AT IDUTYWA AND RETURN ALONG THE SAME ROUTE. OP.8248290. (2) MOAHLODI JOHANNES LETHUSANG JL ID NO 6101245720081. (3)

DISTRICT: SIMONSTAD. POSTAL ADDRESS: 8 ALPHA WAY, OCEAN VIEW, 7975 C/O MASI TAXI ASSOCIATION FISH HOEK P O BOX 1400, MASIPHUMELELE, FISH HOEK,

RIGHT

7974. (4) NEW APPLICATION. (5) 1 X 15 PASSENGERS. (6) THE CONVEYANCE OF TAXI PASSENGERS. (7) AUTHORITY: L4.MASIPHUMELELE - NOORDHOEK _____ FROM TAXI RANK IN MASIPHUMELELE INTO POKELA ROAD, LEFT INTO KOMMETJIE ROAD. LEFT AT OU KAAPSE WAY, LEFT INTO DULIER ROAD AT TAXI RANK LONG BEACH MALL VIA NOORDHOEK ALONG NOORDHOEK MAIN ROAD TO INTERSECTION OF MAIN ROAD AND OU KAAPSE WAY, NOORDHOEK AND RETURN. E14.MASIPHUMELELE - FISH HOEK _____ FROM TAXI RANK IN MASIPHUMELELE, INTO POKELA ROAD, LEFT INTO KOMMETJIE ROAD, LEFT INTO MAIN ROAD FISH HOEK, RIGHT INTO DE WAAL ROAD, INTO TAXI RANK AT FISH HOEK AND RETURN AS FOLLOWS: INTO STATION ROAD, LEFT INTO MATN ROAD, RIGHT INTO KOMMETJIE ROAD, RIGHT INTO POKELA ROAD TO TAXI RANK IN MASIPHUMELELE. J99.MASIPHUMELELE - SIMON'S TOWN FROM MASIPHUMELELE TAXI RANK, TURN LEFT KOMMETJIE ROAD ROBOT RIGHT INTO SIMON'S TOWN MAIN ROAD, RIGHT INTO GLEN ROAD JOIN DAGAMA PARK ROAD TO DAGAMA PARK, FIRST AVENUE STRAIGHT TO 14TH AVENUE, RETURN TO DAGAMA PARK ROAD, GLEN ROAD, RIGHT INTO SIMON'S TOWN MAIN ROAD THROUGH TO SIMON'S TOWN STRAIGHT TO SEAFORTH ALONG MAIN ROAD INTO IXIA CRESCENT MURDOCK VALLEY, STRAIGHT TO MILLERSPOINT SMITH WINKELS BAY AND RETURN VIA RED HILL BACK ΤO MASIPHUMELELE. L56.MASIPHUMELELE - KOMMETJIE FROM TAXI RANK MASIPHUMELELE, RIGHT INTO KOMMETJIE ROAD TO KOMMETJIE MAIN ROAD, LEFT INTO KIRSTEN LAAN, RIGHT INTO TEUBES ROAD JOIN KOMMETJIE MAIN ROAD AND RETURN VIA SCHABROUGH TO MASIPHUMELELE. F98.MASIPHUMELELE - FORT BEAUFORT _____ FROM TAXI RANK IN MASIPHUMELELE, INTO POKALA ROAD, LEFT INTO KOMMETJIE ROAD, LEFT INTO MAIN ROAD FISH HOEK, ALONG MAIN ROAD TO MUIZENBERG, RIGHT INTO R310, LEFT INTO PRINCE GEORGE DRIVE, ONTO M5, RIGHT ONTO NI. ALONG NI TO BEAUFORT WEST, RIGHT ONTO R61 TO ABERDEEN, ONTO N9 TO GRAAF-REINET, RIGHT ONTO R63 TO MAIN ROAD FORT BEAUFORT, LEFT INTO TAXI RANK AT FORT BEAUFORT AND RETURN ALONG THE SAME ROUTE. J75.MASIPHUMELELE - COFIMVABA _____ FROM MASIPHUMELELE TAXI RANK IN POKELA ROAD, LEFT INTO KOMMETJIE ROAD, LEFT INTO MAIN ROAD, FISH HOEK TO MUIZENBERG MAIN ROAD, RIGHT INTO R310, MUIZENBERG, LEFT INTO PRINCE GEORGE DRIVE INTO M5, RIGHT INTO N1 TO BEAUFORT WEST, RIGHT INTO R61 TO ABERDEEN TO N9 TO GRAAFF-REINET, RIGHT INTO R61 TO CRADOCK TO COFIMVABA, LEFT INTO TAXIR ANK COFIMVABA AND RETURN VIA THE SAME ROUTE. Q13.MASIPHUMELELE - IDUTYWA FROM MASIPHUMELELE TAXI RANK IN POLEKA ROAD, LEFT INTO KOMMETJIE ROAD, LEFT INTO MAIN ROAD, FISH HOEK, TO MUIZENBERG, MAIN RAOD,

CONTINUES ON PAGE 642—PART 5



INTO R310, MUIZENBERG, LEFT INTO PRINCE GEORGE DRIVE INTO M5, RIGHT INTO N1 TO BEAUFORT WEST, RIGHT INTO R61 TO ABERDEEN TO N9 TO GRAAFF REINET , RIGHT INTO R61 TO CRADOCK, QUEENSTOWN, LEFT INTO TAXI RANK IN COFIMVABA LEFT TO TSOMO INTO NGQAMAKWE, PASS GCUWA TO THE TAXI RANK AT IDUTYWA AND RETURN ALONG THE SAME ROUTE. OP.8248291. (2) MZAYIWA ZANEMVULA Z ID NO 6806135923088. (3) DISTRICT: SIMONSTAD. POSTAL ADDRESS: 2620 MASEMOLA, MASIPHUMELELE, FISH HOEK, 7975 C/O MASI TAXI ASSOCIATION FISH HOEK P O BOX 1400, MASIPHUMELELE, FISH HOEK, 7974. (4) NEW APPLICATION. (5) 1 X 15 PASSENGERS. (6) THE CONVEYANCE OF TAXI PASSENGERS. (7) AUTHORITY: L4.MASIPHUMELELE - NOORDHOEK -------FROM TAXI RANK IN MASIPHUMELELE INTO POKELA ROAD, LEFT INTO KOMMETJIE ROAD, LEFT AT OU KAAPSE WAY, LEFT INTO DULIER ROAD AT TAXI RANK LONG BEACH MALL VIA NOORDHOEK ALONG NOORDHOEK MAIN ROAD TO INTERSECTION OF MAIN ROAD AND OU KAAPSE WAY, NOORDHOEK AND RETURN. E14.MASIPHUMELELE - FISH HOEK _____ FROM TAXI RANK IN MASIPHUMELELE, INTO POKELA ROAD, LEFT INTO KOMMETJIE ROAD, LEFT INTO MAIN ROAD FISH HOEK, RIGHT INTO DE WAAL ROAD, INTO TAXI RANK AT FISH HOEK AND RETURN AS FOLLOWS: INTO STATION ROAD, LEFT INTO MAIN ROAD, RIGHT INTO KOMMETJIE ROAD, RIGHT INTO POKELA ROAD TO TAXI RANK IN MASIPHUMELELE. J99.MASIPHUMELELE - SIMON'S TOWN FROM MASIPHUMELELE TAXI RANK, TURN LEFT KOMMETJIE ROAD ROBOT RIGHT INTO SIMON'S TOWN MAIN ROAD, RIGHT INTO GLEN ROAD JOIN DAGAMA PARK ROAD TO DAGAMA PARK, FIRST AVENUE STRAIGHT TO 14TH AVENUE, RETURN TO DAGAMA PARK ROAD, GLEN ROAD, RIGHT INTO SIMON'S TOWN MAIN ROAD THROUGH TO SIMON'S TOWN STRAIGHT TO SEAFORTH ALONG MAIN ROAD INTO IXIA CRESCENT MURDOCK VALLEY, STRAIGHT TO MILLERSPOINT SMITH WINKELS BAY AND RETURN VIA RED HILL BACK TO MASIPHUMELELE. L56.MASIPHUMELELE - KOMMETJIE FROM TAXI RANK MASIPHUMELELE, RIGHT INTO KOMMETJIE ROAD TO KOMMETJIE MAIN ROAD, LEFT INTO KIRSTEN LAAN, RIGHT INTO TEUBES ROAD JOIN KOMMETJIE MAIN ROAD AND RETURN VIA SCHABROUGH TO MASIPHUMELELE. F98.MASIPHUMELELE - FORT BEAUFORT ______ FROM TAXI RANK IN MASIPHUMELELE, INTO POKALA ROAD, LEFT INTO KOMMETJIE ROAD, LEFT INTO MAIN ROAD FISH HOEK, ALONG MAIN ROAD TO MUIZENBERG, RIGHT INTO R310, LEFT INTO PRINCE GEORGE DRIVE, ONTO M5, RIGHT ONTO NI. ALONG NI TO BEAUFORT WEST, RIGHT ONTO R61 TO ABERDEEN, ONTO N9 TO GRAAF-REINET, RIGHT ONTO R63 TO MAIN ROAD FORT BEAUFORT, LEFT INTO TAXI RANK AT FORT BEAUFORT AND RETURN ALONG THE SAME ROUTE. J75.MASIPHUMELELE - COFIMVABA FROM MASIPHUMELELE TAXI RANK IN POKELA ROAD, LEFT INTO KOMMETJIE ROAD, LEFT

INTO MAIN ROAD, FISH HOEK TO MUIZENBERG MAIN ROAD, RIGHT INTO R310, MUIZENBERG, LEFT INTO PRINCE GEORGE DRIVE INTO M5, RIGHT INTO N1 TO BEAUFORT WEST, RIGHT INTO R61 TO ABERDEEN TO N9 TO GRAAFF-REINET, RIGHT INTO R61 TO CRADOCK TO COFIMVABA, LEFT INTO TAXIR ANK COFIMVABA AND RETURN VIA THE SAME ROUTE. Q13.MASIPHUMELELE - IDUTYWA _____ FROM MASIPHUMELELE TAXI RANK IN POLEKA ROAD, LEFT INTO KOMMETJIE ROAD, LEFT INTO MAIN ROAD, FISH HOEK, TO MUIZENBERG, MAIN RAOD, RIGHT INTO R310, MUIZENBERG, LEFT INTO PRINCE GEORGE DRIVE INTO M5, RIGHT INTO N1 TO BEAUFORT WEST, RIGHT INTO R61 TO ABERDEEN TO N9 ΤO GRAAFF REINET , RIGHT INTO R61 TO CRADOCK, QUEENSTOWN, LEFT INTO TAXI TO TSOMO INTO NGQAMAKWE, PASS GCUWA TO RANK IN COFIMVABA LEFT THE TAXI RANK AT IDUTYWA AND RETURN ALONG THE SAME ROUTE. OP.8248292. (2) NDARANA BOYCEY SAMUEL S ID NO 5509175482087. (3) DISTRICT: SIMONSTAD. POSTAL ADDRESS: P O BOX 1428, SUNVALLEY, FISHHOEK, 7975 C/O MASI TAXI ASSOCIATION FISH HOEK P O BOX 1400, MASIPHUMELELE, FISH HOEK, 7974. (4) NEW APPLICATION. (5) 1 X 15 PASSENGERS. (6) THE CONVEYANCE OF TAXI PASSENGERS. (7) AUTHORITY: L4.MASIPHUMELELE - NOORDHOEK _____ FROM TAXI RANK IN MASIPHUMELELE INTO POKELA ROAD, LEFT INTO KOMMETJIE ROAD, LEFT AT OU KAAPSE WAY, LEFT INTO DULIER ROAD AT TAXI RANK LONG BEACH MALL VIA NOORDHOEK ALONG NOORDHOEK MAIN ROAD TO INTERSECTION OF MAIN ROAD AND OU KAAPSE WAY, NOORDHOEK AND RETURN. E14.MASIPHUMELELE - FISH HOEK _____ FROM TAXI RANK IN MASIPHUMELELE, INTO POKELA ROAD, LEFT INTO KOMMETJIE ROAD, LEFT INTO MAIN ROAD FISH HOEK, RIGHT INTO DE WAAL ROAD, INTO TAXI RANK AT FISH HOEK AND RETURN AS FOLLOWS: INTO STATION ROAD, LEFT INTO MAIN ROAD, RIGHT INTO KOMMETJIE ROAD, RIGHT INTO POKELA ROAD TO TAXI RANK IN MASIPHUMELELE. J99.MASIPHUMELELE - SIMON'S TOWN _____ FROM MASIPHUMELELE TAXI RANK, TURN LEFT KOMMETJIE ROAD ROBOT RIGHT INTO SIMON'S TOWN MAIN ROAD, RIGHT INTO GLEN ROAD JOIN DAGAMA PARK ROAD TO DAGAMA PARK, FIRST AVENUE STRAIGHT TO 14TH AVENUE, RETURN TO DAGAMA PARK ROAD, GLEN ROAD, RIGHT INTO SIMON'S TOWN MAIN ROAD THROUGH TO SIMON'S TOWN STRAIGHT TO SEAFORTH ALONG MAIN ROAD INTO IXIA CRESCENT MURDOCK VALLEY, STRAIGHT TO MILLERSPOINT SMITH WINKELS BAY AND RETURN VIA RED HILL BACK ТO MASIPHUMELELE. L56.MASIPHUMELELE - KOMMETJIE _____ FROM TAXI RANK MASIPHUMELELE, RIGHT INTO KOMMETJIE ROAD TO KOMMETJIE MAIN ROAD, LEFT INTO KIRSTEN LAAN, RIGHT INTO TEUBES ROAD JOIN KOMMETJIE MAIN ROAD AND RETURN VIA SCHABROUGH TO MASIPHUMELELE. F98.MASIPHUMELELE - FORT BEAUFORT

FROM TAXI RANK IN MASIPHUMELELE, INTO POKALA ROAD, LEFT INTO KOMMETJIE ROAD, LEFT INTO MAIN ROAD FISH HOEK, ALONG MAIN ROAD TO MUIZENBERG, RIGHT INTO R310, LEFT INTO PRINCE GEORGE DRIVE, ONTO M5, RIGHT ONTO NI. ALONG NI TO BEAUFORT WEST, RIGHT ONTO R61 TO ABERDEEN, ONTO N9 TO GRAAF-REINET, RIGHT ONTO R63 TO MAIN ROAD FORT BEAUFORT, LEFT INTO TAXI RANK AT FORT BEAUFORT AND RETURN ALONG THE SAME ROUTE. J75.MASIPHUMELELE - COFIMVABA FROM MASIPHUMELELE TAXI RANK IN POKELA ROAD, LEFT INTO KOMMETJIE ROAD, LEFT INTO MAIN ROAD, FISH HOEK TO MUIZENBERG MAIN ROAD, RIGHT INTO R310, MUIZENBERG, LEFT INTO PRINCE GEORGE DRIVE INTO M5, RIGHT INTO N1 TO BEAUFORT WEST, RIGHT INTO R61 TO ABERDEEN TO N9 TO GRAAFF-REINET, RIGHT INTO R61 TO CRADOCK TO COFIMVABA, LEFT INTO TAXIR ANK COFIMVABA AND RETURN VIA THE SAME ROUTE. Q13.MASIPHUMELELE - IDUTYWA FROM MASIPHUMELELE TAXI RANK IN POLEKA ROAD, LEFT INTO KOMMETJIE ROAD, LEFT INTO MAIN ROAD, FISH HOEK, TO MUIZENBERG, MAIN RAOD, RIGHT INTO R310, MUIZENBERG, LEFT INTO PRINCE GEORGE DRIVE INTO M5, RIGHT INTO N1 TO BEAUFORT WEST, RIGHT INTO R61 TO ABERDEEN TO N9 TO GRAAFF REINET , RIGHT INTO R61 TO CRADOCK, QUEENSTOWN, LEFT INTO TXAT RANK IN COFIMVABA LEFT TO TSOMO INTO NGQAMAKWE, PASS GCUWA TO THE TAXI RANK AT IDUTYWA AND RETURN ALONG THE SAME ROUTE. OP.8248293. (2) TWASILE MONWABISI DIFFERENCE MD ID NO 5204215683080. (3) DISTRICT: SIMONSTAD. POSTAL ADDRESS: 1499 POKELA STREET, MASIPHUMELELE, FISH HOEK, 7975 C/O MASI TAXI ASSOCIATION FISH HOEK P O BOX 1400, MASIPHUMELELE, FISH HOEK, 7974. (4) NEW APPLICATION. (5) 1 X 15 PASSENGERS. (6) THE CONVEYANCE OF TAXI PASSENGERS. (7) AUTHORITY: L4.MASIPHUMELELE - NOORDHOEK ------FROM TAXI RANK IN MASIPHUMELELE INTO POKELA ROAD, LEFT INTO KOMMETJIE ROAD, LEFT AT OU KAAPSE WAY, LEFT INTO DULIER ROAD AT TAXI RANK LONG BEACH MALL VIA NOORDHOEK ALONG NOORDHOEK MAIN ROAD TO INTERSECTION OF MAIN ROAD AND OU KAAPSE WAY, NOORDHOEK AND RETURN. E14.MASIPHUMELELE - FISH HOEK _____ FROM TAXI RANK IN MASIPHUMELELE, INTO POKELA ROAD, LEFT INTO KOMMETJIE ROAD, LEFT INTO MAIN ROAD FISH HOEK, RIGHT INTO DE WAAL ROAD, INTO TAXI RANK AT FISH HOEK AND RETURN AS FOLLOWS: INTO STATION ROAD, LEFT INTO MATN ROAD, RIGHT INTO KOMMETJIE ROAD, RIGHT INTO POKELA ROAD TO TAXI RANK IN MASIPHUMELELE. J99.MASIPHUMELELE - SIMON'S TOWN _____ FROM MASIPHUMELELE TAXI RANK, TURN LEFT KOMMETJIE ROAD ROBOT RIGHT INTO SIMON'S TOWN MAIN ROAD, RIGHT INTO GLEN ROAD JOIN DAGAMA PARK ROAD TO DAGAMA PARK, FIRST AVENUE STRAIGHT TO 14TH AVENUE, RETURN TO DAGAMA PARK ROAD, GLEN ROAD, RIGHT INTO SIMON'S TOWN MAIN ROAD THROUGH TO SIMON'S

TOWN

STRAIGHT TO SEAFORTH ALONG MAIN ROAD INTO IXIA CRESCENT MURDOCK VALLEY, STRAIGHT TO MILLERSPOINT SMITH WINKELS BAY AND RETURN VIA RED HILL BACK ТО MASIPHUMELELE. L56.MASIPHUMELELE - KOMMETJIE _____ FROM TAXI RANK MASIPHUMELELE, RIGHT INTO KOMMETJIE ROAD TO KOMMETJIE MAIN ROAD, LEFT INTO KIRSTEN LAAN, RIGHT INTO TEUBES ROAD JOIN KOMMETJIE MAIN ROAD AND RETURN VIA SCHABROUGH TO MASIPHUMELELE. F98.MASIPHUMELELE - FORT BEAUFORT FROM TAXI RANK IN MASIPHUMELELE, INTO POKALA ROAD, LEFT INTO KOMMETJIE ROAD, LEFT INTO MAIN ROAD FISH HOEK, ALONG MAIN ROAD TO MUIZENBERG, RIGHT INTO R310, LEFT INTO PRINCE GEORGE DRIVE, ONTO M5, RIGHT ONTO NI. ALONG NI TO BEAUFORT WEST, RIGHT ONTO R61 TO ABERDEEN, ONTO N9 TO GRAAF-REINET, RIGHT ONTO R63 TO MAIN ROAD FORT BEAUFORT, LEFT INTO TAXI RANK AT FORT BEAUFORT AND RETURN ALONG THE SAME ROUTE. J75.MASIPHUMELELE - COFIMVABA _____ FROM MASIPHUMELELE TAXI RANK IN POKELA ROAD, LEFT INTO KOMMETJIE ROAD, LEFT INTO MAIN ROAD, FISH HOEK TO MUIZENBERG MAIN ROAD, RIGHT INTO R310, MUIZENBERG, LEFT INTO PRINCE GEORGE DRIVE INTO M5, RIGHT INTO N1 TO BEAUFORT WEST, RIGHT INTO R61 TO ABERDEEN TO N9 TO GRAAFF-REINET, RIGHT INTO R61 TO CRADOCK TO COFIMVABA, LEFT INTO TAXIR ANK COFIMVABA AND RETURN VIA THE SAME ROUTE. Q13.MASIPHUMELELE - IDUTYWA _____ FROM MASIPHUMELELE TAXI RANK IN POLEKA ROAD, LEFT INTO KOMMETJIE ROAD, LEFT INTO MAIN ROAD, FISH HOEK, TO MUIZENBERG, MAIN RAOD, RIGHT INTO R310, MUIZENBERG, LEFT INTO PRINCE GEORGE DRIVE INTO M5, RIGHT INTO N1 TO BEAUFORT WEST, RIGHT INTO R61 TO ABERDEEN TO N9 TO GRAAFF REINET , RIGHT INTO R61 TO CRADOCK, QUEENSTOWN, LEFT INTO TAXI RANK IN COFIMVABA LEFT TO TSOMO INTO NGQAMAKWE, PASS GCUWA TO THE TAXI RANK AT IDUTYWA AND RETURN ALONG THE SAME ROUTE. OP.8248294. (2) GOBELO ZUKILE Z ID NO 6808086523081. (3) DISTRICT: SIMONSTAD. POSTAL ADDRESS: 2685 NTANTALA ROAD, MASIPHUMELELE, FISHHOEK, 7975 C/O MASI TAXI ASSOCIATION FISH HOEK P O BOX 1400, MASIPHUMELELE, FISH HOEK, 7974. (4) NEW APPLICATION. (5) 1 X 15 PASSENGERS. (6) THE CONVEYANCE OF TAXI PASSENGERS. (7) AUTHORITY: L4.MASIPHUMELELE - NOORDHOEK FROM TAXI RANK IN MASIPHUMELELE INTO POKELA ROAD, LEFT INTO KOMMETJIE ROAD, LEFT AT OU KAAPSE WAY, LEFT INTO DULIER ROAD AT TAXI RANK LONG BEACH MALL VIA NOORDHOEK ALONG NOORDHOEK MAIN ROAD TO INTERSECTION OF MAIN ROAD AND OU KAAPSE WAY, NOORDHOEK AND RETURN. E14.MASIPHUMELELE - FISH HOEK FROM TAXI RANK IN MASIPHUMELELE, INTO POKELA ROAD, LEFT INTO KOMMETJIE

ROAD, LEFT INTO MAIN ROAD FISH HOEK, RIGHT INTO DE WAAL ROAD, INTO TAXI

RANK AT FISH HOEK AND RETURN AS FOLLOWS: INTO STATION ROAD, LEFT INTO MATN ROAD, RIGHT INTO KOMMETJIE ROAD, RIGHT INTO POKELA ROAD TO TAXI RANK IN MASIPHUMELELE. J99.MASIPHUMELELE - SIMON'S TOWN -------FROM MASIPHUMELELE TAXI RANK, TURN LEFT KOMMETJIE ROAD ROBOT RIGHT INTO SIMON'S TOWN MAIN ROAD, RIGHT INTO GLEN ROAD JOIN DAGAMA PARK ROAD TO DAGAMA PARK, FIRST AVENUE STRAIGHT TO 14TH AVENUE, RETURN TO DAGAMA PARK ROAD, GLEN ROAD, RIGHT INTO SIMON'S TOWN MAIN ROAD THROUGH TO SIMON'S TOWN STRAIGHT TO SEAFORTH ALONG MAIN ROAD INTO IXIA CRESCENT MURDOCK VALLEY, STRAIGHT TO MILLERSPOINT SMITH WINKELS BAY AND RETURN VIA RED HILL BACK ΤO MASIPHUMELELE. L56.MASIPHUMELELE - KOMMETJIE _____ FROM TAXI RANK MASIPHUMELELE, RIGHT INTO KOMMETJIE ROAD TO KOMMETJIE MAIN ROAD, LEFT INTO KIRSTEN LAAN, RIGHT INTO TEUBES ROAD JOIN KOMMETJIE MAIN ROAD AND RETURN VIA SCHABROUGH TO MASIPHUMELELE. F98.MASIPHUMELELE - FORT BEAUFORT FROM TAXI RANK IN MASIPHUMELELE, INTO POKALA ROAD, LEFT INTO KOMMETJIE ROAD, LEFT INTO MAIN ROAD FISH HOEK, ALONG MAIN ROAD TO MUIZENBERG, RIGHT INTO R310, LEFT INTO PRINCE GEORGE DRIVE, ONTO M5, RIGHT ONTO NI. ALONG NI TO BEAUFORT WEST, RIGHT ONTO R61 TO ABERDEEN, ONTO N9 TO GRAAF-REINET, RIGHT ONTO R63 TO MAIN ROAD FORT BEAUFORT, LEFT INTO TAXI RANK AT FORT BEAUFORT AND RETURN ALONG THE SAME ROUTE. J75.MASIPHUMELELE - COFIMVABA FROM MASIPHUMELELE TAXI RANK IN POKELA ROAD, LEFT INTO KOMMETJIE ROAD, LEFT INTO MAIN ROAD, FISH HOEK TO MUIZENBERG MAIN ROAD, RIGHT INTO R310, MUIZENBERG, LEFT INTO PRINCE GEORGE DRIVE INTO M5, RIGHT INTO N1 TO BEAUFORT WEST, RIGHT INTO R61 TO ABERDEEN TO N9 TO GRAAFF-REINET, RIGHT INTO R61 TO CRADOCK TO COFIMVABA, LEFT INTO TAXIR ANK COFIMVABA AND RETURN VIA THE SAME ROUTE. Q13.MASIPHUMELELE - IDUTYWA ------FROM MASIPHUMELELE TAXI RANK IN POLEKA ROAD, LEFT INTO KOMMETJIE ROAD, LEFT INTO MAIN ROAD, FISH HOEK, TO MUIZENBERG, MAIN RAOD, RIGHT INTO R310, MUIZENBERG, LEFT INTO PRINCE GEORGE DRIVE INTO M5, RIGHT INTO N1 TO BEAUFORT WEST, RIGHT INTO R61 TO ABERDEEN TO N9 ΤO GRAAFF REINET , RIGHT INTO R61 TO CRADOCK, QUEENSTOWN, LEFT INTO TAXT RANK IN COFIMVABA LEFT TO TSOMO INTO NGQAMAKWE, PASS GCUWA TO THE TAXI RANK AT IDUTYWA AND RETURN ALONG THE SAME ROUTE. OP.8248295. (2) MAKIWANE NOZUKO PATIENCE NP ID NO 6206160852080. (3) DISTRICT: SIMONSTAD. POSTAL ADDRESS: 2686 NTANTALA RD, MASIPHUMELELE, FISH HOEK, 7974 C/O MASI TAXI ASSOCIATION FISH HOEK P O BOX 1400, MASIPHUMELELE, FISH HOEK, 7974. (4) NEW APPLICATION. (5) 1 X 15

PASSENGERS. (6) THE CONVEYANCE OF TAXI PASSENGERS. (7) AUTHORITY:

L4.MASIPHUMELELE - NOORDHOEK

FROM TAXI RANK IN MASIPHUMELELE INTO POKELA ROAD, LEFT INTO KOMMETJIE ROAD, LEFT AT OU KAAPSE WAY, LEFT INTO DULIER ROAD AT TAXI RANK LONG BEACH MALL VIA NOORDHOEK ALONG NOORDHOEK MAIN ROAD TO INTERSECTION OF MAIN ROAD AND OU KAAPSE WAY, NOORDHOEK AND RETURN. E14.MASIPHUMELELE - FISH HOEK -------FROM TAXI RANK IN MASIPHUMELELE, INTO POKELA ROAD, LEFT INTO KOMMETJIE ROAD, LEFT INTO MAIN ROAD FISH HOEK, RIGHT INTO DE WAAL ROAD, INTO TAXI RANK AT FISH HOEK AND RETURN AS FOLLOWS: INTO STATION ROAD, LEFT INTO MATN ROAD, RIGHT INTO KOMMETJIE ROAD, RIGHT INTO POKELA ROAD TO TAXI RANK IN MASIPHUMELELE. J99.MASIPHUMELELE - SIMON'S TOWN FROM MASIPHUMELELE TAXI RANK, TURN LEFT KOMMETJIE ROAD ROBOT RIGHT INTO SIMON'S TOWN MAIN ROAD, RIGHT INTO GLEN ROAD JOIN DAGAMA PARK ROAD TO DAGAMA PARK, FIRST AVENUE STRAIGHT TO 14TH AVENUE, RETURN TO DAGAMA PARK ROAD, GLEN ROAD, RIGHT INTO SIMON'S TOWN MAIN ROAD THROUGH TO SIMON'S TOWN STRAIGHT TO SEAFORTH ALONG MAIN ROAD INTO IXIA CRESCENT MURDOCK VALLEY, STRAIGHT TO MILLERSPOINT SMITH WINKELS BAY AND RETURN VIA RED HILL BACK ΤO MASIPHUMELELE. L56.MASIPHUMELELE - KOMMETJIE _____ FROM TAXI RANK MASIPHUMELELE, RIGHT INTO KOMMETJIE ROAD TO KOMMETJIE MAIN ROAD, LEFT INTO KIRSTEN LAAN, RIGHT INTO TEUBES ROAD JOIN KOMMETJIE MAIN ROAD AND RETURN VIA SCHABROUGH TO MASIPHUMELELE. F98.MASIPHUMELELE - FORT BEAUFORT _____ FROM TAXI RANK IN MASIPHUMELELE, INTO POKALA ROAD, LEFT INTO KOMMETJIE ROAD, LEFT INTO MAIN ROAD FISH HOEK, ALONG MAIN ROAD TO MUIZENBERG, RIGHT INTO R310, LEFT INTO PRINCE GEORGE DRIVE, ONTO M5, RIGHT ONTO NI. ALONG NI TO BEAUFORT WEST, RIGHT ONTO R61 TO ABERDEEN, ONTO N9 TO GRAAF-REINET, RIGHT ONTO R63 TO MAIN ROAD FORT BEAUFORT, LEFT INTO TAXI RANK AT FORT BEAUFORT AND RETURN ALONG THE SAME ROUTE. J75.MASIPHUMELELE - COFIMVABA ------FROM MASIPHUMELELE TAXI RANK IN POKELA ROAD, LEFT INTO KOMMETJIE ROAD, LEFT INTO MAIN ROAD, FISH HOEK TO MUIZENBERG MAIN ROAD, RIGHT INTO R310, MUIZENBERG, LEFT INTO PRINCE GEORGE DRIVE INTO M5, RIGHT INTO N1 TO BEAUFORT WEST, RIGHT INTO R61 TO ABERDEEN TO N9 TO GRAAFF-REINET, RIGHT INTO R61 TO CRADOCK TO COFIMVABA, LEFT INTO TAXIR ANK COFIMVABA AND RETURN VIA THE SAME ROUTE. Q13.MASIPHUMELELE - IDUTYWA _____ FROM MASIPHUMELELE TAXI RANK IN POLEKA ROAD, LEFT INTO KOMMETJIE ROAD, LEFT INTO MAIN ROAD, FISH HOEK, TO MUIZENBERG, MAIN RAOD, RIGHT INTO R310, MUIZENBERG, LEFT INTO PRINCE GEORGE DRIVE INTO M5, RIGHT INTO N1 TO BEAUFORT WEST, RIGHT INTO R61 TO ABERDEEN TO N9 TO

GRAAFF REINET , RIGHT INTO R61 TO CRADOCK, QUEENSTOWN, LEFT INTO TAXI RANK IN COFIMVABA LEFT TO TSOMO INTO NGQAMAKWE, PASS GCUWA TO THE TAXI RANK AT IDUTYWA AND RETURN ALONG THE SAME ROUTE. OP.8248296. (2) ESTERHUIZEN DONOVAN ROBERT DR ID NO 6701205178087. (3) DISTRICT: WYNBERG. POSTAL ADDRESS: 33 KLAPPERBOS STREET, KEWTOWN, ATHLONE, 7764. (4) NEW APPLICATION. (5) 1 X 4 PASSENGERS. (6) THE CONVEYANCE OF OTHER. (7) AUTHORITY: CHARTER SERVICE _____ FROM PLACE OF BUSINESS IN KEWTON, ATHLONE IN A PICK UP RADIUS OF 20KM TO POINTS WITHIN THE WESTERN CAPE AND RETURN. OP.8248297. (2) SEPTEMBER N ID NO 6807020420081. (3) DISTRICT: WYNBERG. POSTAL ADDRESS: 33 KLAPPERBOS STREET, KEWTOWN, ATHLONE, 7764. (4) NEW APPLICATION. (5) 1 X 4 PASSENGERS. (6) THE CONVEYANCE OF OTHER. (7) AUTHORITY: CHARTER SERVICE _____ FROM PLACE OF BUSINESS IN KEWTON, ATHLONE IN A PICK UP RADIUS OF 20KM TO POINTS WITHIN THE WESTERN CAPE AND RETURN. OP.8248299. (2) PETER WANDILE MAXWELL WM ID NO 8004155655081. (3) DISTRICT: SIMONSTAD. POSTAL ADDRESS: 1458 POKELA ROAD, MASIPHUMELELE, FISHHOEK, 7975 C/O MASI TAXI ASSOCIATION FISH HOEK P O BOX 1400, MASIPHUMELELE, FISH HOEK, 7974. (4) NEW APPLICATION. (5) 1 X 15 PASSENGERS. (6) THE CONVEYANCE OF TAXI PASSENGERS. (7) AUTHORITY: L4.MASIPHUMELELE - NOORDHOEK _____ FROM TAXI RANK IN MASIPHUMELELE INTO POKELA ROAD, LEFT INTO KOMMETJIE ROAD, LEFT AT OU KAAPSE WAY, LEFT INTO DULIER ROAD AT TAXI RANK LONG BEACH MALL VIA NOORDHOEK ALONG NOORDHOEK MAIN ROAD TO INTERSECTION OF MAIN ROAD AND OU KAAPSE WAY, NOORDHOEK AND RETURN. E14.MASIPHUMELELE - FISH HOEK -----FROM TAXI RANK IN MASIPHUMELELE, INTO POKELA ROAD, LEFT INTO KOMMETJIE ROAD, LEFT INTO MAIN ROAD FISH HOEK, RIGHT INTO DE WAAL ROAD, INTO TAXI RANK AT FISH HOEK AND RETURN AS FOLLOWS: INTO STATION ROAD, LEFT INTO MAIN ROAD, RIGHT INTO KOMMETJIE ROAD, RIGHT INTO POKELA ROAD TO TAXI RANK IN MASIPHUMELELE. J99.MASIPHUMELELE - SIMON'S TOWN FROM MASIPHUMELELE TAXI RANK, TURN LEFT KOMMETJIE ROAD ROBOT RIGHT INTO SIMON'S TOWN MAIN ROAD, RIGHT INTO GLEN ROAD JOIN DAGAMA PARK ROAD TO DAGAMA PARK, FIRST AVENUE STRAIGHT TO 14TH AVENUE, RETURN TO DAGAMA PARK ROAD, GLEN ROAD, RIGHT INTO SIMON'S TOWN MAIN ROAD THROUGH TO SIMON'S TOWN STRAIGHT TO SEAFORTH ALONG MAIN ROAD INTO IXIA CRESCENT MURDOCK VALLEY, STRAIGHT TO MILLERSPOINT SMITH WINKELS BAY AND RETURN VIA RED HILL BACK ΤO MASIPHUMELELE. L56.MASIPHUMELELE - KOMMETJIE _____ FROM TAXI RANK MASIPHUMELELE, RIGHT INTO KOMMETJIE ROAD TO KOMMETJIE MAIN

ROAD, LEFT INTO KIRSTEN LAAN, RIGHT INTO TEUBES ROAD JOIN KOMMETJIE MAIN ROAD AND RETURN VIA SCHABROUGH TO MASIPHUMELELE. F98.MASIPHUMELELE - FORT BEAUFORT FROM TAXI RANK IN MASIPHUMELELE, INTO POKALA ROAD, LEFT INTO KOMMETJIE ROAD. LEFT INTO MAIN ROAD FISH HOEK, ALONG MAIN ROAD TO MUIZENBERG, RIGHT INTO R310, LEFT INTO PRINCE GEORGE DRIVE, ONTO M5, RIGHT ONTO NI. ALONG NI TO BEAUFORT WEST, RIGHT ONTO R61 TO ABERDEEN, ONTO N9 TO GRAAF-REINET, RIGHT ONTO R63 TO MAIN ROAD FORT BEAUFORT, LEFT INTO TAXI RANK AT FORT BEAUFORT AND RETURN ALONG THE SAME ROUTE. J75.MASIPHUMELELE - COFIMVABA FROM MASIPHUMELELE TAXI RANK IN POKELA ROAD, LEFT INTO KOMMETJIE ROAD, LEFT INTO MAIN ROAD, FISH HOEK TO MUIZENBERG MAIN ROAD, RIGHT INTO R310, MUIZENBERG, LEFT INTO PRINCE GEORGE DRIVE INTO M5, RIGHT INTO N1 TO BEAUFORT WEST, RIGHT INTO R61 TO ABERDEEN TO N9 TO GRAAFF-REINET, RIGHT INTO R61 TO CRADOCK TO COFIMVABA, LEFT INTO TAXIR ANK COFIMVABA AND RETURN VIA THE SAME ROUTE. Q13.MASIPHUMELELE - IDUTYWA _____ FROM MASIPHUMELELE TAXI RANK IN POLEKA ROAD, LEFT INTO KOMMETJIE ROAD, LEFT INTO MAIN ROAD, FISH HOEK, TO MUIZENBERG, MAIN RAOD, RIGHT INTO R310, MUIZENBERG, LEFT INTO PRINCE GEORGE DRIVE INTO M5, RIGHT INTO N1 TO BEAUFORT WEST, RIGHT INTO R61 TO ABERDEEN TO N9 TO INTO R61 TO CRADOCK, QUEENSTOWN, LEFT GRAAFF REINET , RIGHT TNTO TAXI RANK IN COFIMVABA LEFT TO TSOMO INTO NGQAMAKWE, PASS GCUWA TO THE TAXI RANK AT IDUTYWA AND RETURN ALONG THE SAME ROUTE. OP.8248303. (2) MKHWANAZI MAMPHO ANNA MA ID NO 6907020352084. (3) DISTRICT: SIMONSTAD. POSTAL ADDRESS: MOTHOPENG STREET 1640, MASIPHUMELELE, MASIPHUMELELE, 7975 C/O MASI TAXI ASSOCIATION FISH HOEK P O BOX 1400, MASIPHUMELELE, FISH HOEK, 7974. (4) NEW APPLICATION. (5) 1 X 15 PASSENGERS. (6) THE CONVEYANCE OF TAXI PASSENGERS. (7) AUTHORITY: L4.MASIPHUMELELE - NOORDHOEK _____ FROM TAXI RANK IN MASIPHUMELELE INTO POKELA ROAD, LEFT INTO KOMMETJIE ROAD, LEFT AT OU KAAPSE WAY, LEFT INTO DULIER ROAD AT TAXI RANK LONG BEACH MALL VIA NOORDHOEK ALONG NOORDHOEK MAIN ROAD TO INTERSECTION OF MAIN ROAD AND OU KAAPSE WAY, NOORDHOEK AND RETURN. E14.MASIPHUMELELE - FISH HOEK FROM TAXI RANK IN MASIPHUMELELE, INTO POKELA ROAD, LEFT INTO KOMMETJIE ROAD, LEFT INTO MAIN ROAD FISH HOEK, RIGHT INTO DE WAAL ROAD, INTO TAXI RANK AT FISH HOEK AND RETURN AS FOLLOWS: INTO STATION ROAD, LEFT INTO MAIN ROAD, RIGHT INTO KOMMETJIE ROAD, RIGHT INTO POKELA ROAD TO TAXI RANK IN MASIPHUMELELE. J99.MASIPHUMELELE - SIMON'S TOWN ------FROM MASIPHUMELELE TAXI RANK, TURN LEFT KOMMETJIE ROAD ROBOT RIGHT INTO

SIMON'S TOWN MAIN ROAD, RIGHT INTO GLEN ROAD JOIN DAGAMA PARK ROAD TO DAGAMA PARK, FIRST AVENUE STRAIGHT TO 14TH AVENUE, RETURN TO DAGAMA PARK ROAD, GLEN ROAD, RIGHT INTO SIMON'S TOWN MAIN ROAD THROUGH TO SIMON'S TOWN STRAIGHT TO SEAFORTH ALONG MAIN ROAD INTO IXIA CRESCENT MURDOCK VALLEY, STRAIGHT TO MILLERSPOINT SMITH WINKELS BAY AND RETURN VIA RED HILL BACK ΤO MASIPHUMELELE. L56.MASIPHUMELELE - KOMMETJIE _____. FROM TAXI RANK MASIPHUMELELE, RIGHT INTO KOMMETJIE ROAD TO KOMMETJIE MAIN ROAD, LEFT INTO KIRSTEN LAAN, RIGHT INTO TEUBES ROAD JOIN KOMMETJIE MAIN ROAD AND RETURN VIA SCHABROUGH TO MASIPHUMELELE. F98.MASIPHUMELELE - FORT BEAUFORT ------FROM TAXI RANK IN MASIPHUMELELE, INTO POKALA ROAD, LEFT INTO KOMMETJIE ROAD, LEFT INTO MAIN ROAD FISH HOEK, ALONG MAIN ROAD TO MUIZENBERG, RIGHT INTO R310, LEFT INTO PRINCE GEORGE DRIVE, ONTO M5, RIGHT ONTO NI. ALONG NI TO BEAUFORT WEST, RIGHT ONTO R61 TO ABERDEEN, ONTO N9 TO GRAAF-REINET, RIGHT ONTO R63 TO MAIN ROAD FORT BEAUFORT, LEFT INTO TAXI RANK AT FORT BEAUFORT AND RETURN ALONG THE SAME ROUTE. J75.MASIPHUMELELE - COFIMVABA FROM MASIPHUMELELE TAXI RANK IN POKELA ROAD, LEFT INTO KOMMETJIE ROAD, LEFT INTO MAIN ROAD, FISH HOEK TO MUIZENBERG MAIN ROAD, RIGHT INTO R310, MUIZENBERG, LEFT INTO PRINCE GEORGE DRIVE INTO M5, RIGHT INTO N1 TO BEAUFORT WEST, RIGHT INTO R61 TO ABERDEEN TO N9 TO GRAAFF-REINET, RIGHT INTO R61 TO CRADOCK TO COFIMVABA, LEFT INTO TAXIR ANK COFIMVABA AND RETURN VIA THE SAME ROUTE. Q13.MASIPHUMELELE - IDUTYWA _____ FROM MASIPHUMELELE TAXI RANK IN POLEKA ROAD, LEFT INTO KOMMETJIE ROAD, LEFT INTO MAIN ROAD, FISH HOEK, TO MUIZENBERG, MAIN RAOD, RIGHT INTO R310, MUIZENBERG, LEFT INTO PRINCE GEORGE DRIVE INTO M5, RIGHT INTO N1 TO BEAUFORT WEST, RIGHT INTO R61 TO ABERDEEN TO N9 ТО GRAAFF REINET , RIGHT INTO R61 TO CRADOCK, QUEENSTOWN, LEFT INTO TAXI RANK IN COFIMVABA LEFT TO TSOMO INTO NGQAMAKWE, PASS GCUWA TO THE TAXI RANK AT IDUTYWA AND RETURN ALONG THE SAME ROUTE. OP.8248304. (2) GOBELO PHETHENJE ANDERSON PA ID NO 6202025973088. (3) DISTRICT: SIMONSTAD. POSTAL ADDRESS: 1811 SITE 5, KOMMETJIE ROAD, FISH HOEK, 7975 C/O MASI TAXI ASSOCIATION FISH HOEK P O BOX 1400, MASIPHUMELELE, FISH HOEK, 7974. (4) NEW APPLICATION. (5) 1 X 15 PASSENGERS. (6) THE CONVEYANCE OF TAXI PASSENGERS. (7) AUTHORITY: L4.MASIPHUMELELE - NOORDHOEK ------FROM TAXI RANK IN MASIPHUMELELE INTO POKELA ROAD, LEFT INTO KOMMETJIE ROAD, LEFT AT OU KAAPSE WAY, LEFT INTO DULIER ROAD AT TAXI RANK LONG BEACH MALL VIA NOORDHOEK ALONG NOORDHOEK MAIN ROAD TO INTERSECTION OF MAIN ROAD AND

KAAPSE WAY, NOORDHOEK AND RETURN.

OU

E14.MASIPHUMELELE - FISH HOEK -------FROM TAXI RANK IN MASIPHUMELELE, INTO POKELA ROAD, LEFT INTO KOMMETJIE ROAD, LEFT INTO MAIN ROAD FISH HOEK, RIGHT INTO DE WAAL ROAD, INTO TAXI RANK AT FISH HOEK AND RETURN AS FOLLOWS: INTO STATION ROAD, LEFT INTO MAIN ROAD, RIGHT INTO KOMMETJIE ROAD, RIGHT INTO POKELA ROAD TO TAXI RANK IN MASIPHUMELELE. J99.MASIPHUMELELE - SIMON'S TOWN _____ FROM MASIPHUMELELE TAXI RANK, TURN LEFT KOMMETJIE ROAD ROBOT RIGHT INTO SIMON'S TOWN MAIN ROAD, RIGHT INTO GLEN ROAD JOIN DAGAMA PARK ROAD TO DAGAMA PARK, FIRST AVENUE STRAIGHT TO 14TH AVENUE, RETURN TO DAGAMA PARK ROAD, GLEN ROAD, RIGHT INTO SIMON'S TOWN MAIN ROAD THROUGH TO SIMON'S TOWN STRAIGHT TO SEAFORTH ALONG MAIN ROAD INTO IXIA CRESCENT MURDOCK VALLEY, STRAIGHT TO MILLERSPOINT SMITH WINKELS BAY AND RETURN VIA RED HILL BACK TΟ MASIPHUMELELE. L56.MASIPHUMELELE - KOMMETJIE ------FROM TAXI RANK MASIPHUMELELE, RIGHT INTO KOMMETJIE ROAD TO KOMMETJIE MAIN ROAD, LEFT INTO KIRSTEN LAAN, RIGHT INTO TEUBES ROAD JOIN KOMMETJIE MAIN ROAD AND RETURN VIA SCHABROUGH TO MASIPHUMELELE. F98.MASIPHUMELELE - FORT BEAUFORT ------FROM TAXI RANK IN MASIPHUMELELE, INTO POKALA ROAD, LEFT INTO KOMMETJIE ROAD, LEFT INTO MAIN ROAD FISH HOEK, ALONG MAIN ROAD TO MUIZENBERG, RIGHT INTO R310, LEFT INTO PRINCE GEORGE DRIVE, ONTO M5, RIGHT ONTO NI. ALONG NI TO BEAUFORT WEST, RIGHT ONTO R61 TO ABERDEEN, ONTO N9 TO GRAAF-REINET, RIGHT ONTO R63 TO MAIN ROAD FORT BEAUFORT, LEFT INTO TAXI RANK AT FORT BEAUFORT AND RETURN ALONG THE SAME ROUTE. J75.MASIPHUMELELE - COFIMVABA -----FROM MASIPHUMELELE TAXI RANK IN POKELA ROAD, LEFT INTO KOMMETJIE ROAD, LEFT INTO MAIN ROAD, FISH HOEK TO MUIZENBERG MAIN ROAD, RIGHT INTO R310, MUIZENBERG, LEFT INTO PRINCE GEORGE DRIVE INTO M5, RIGHT INTO N1 TO BEAUFORT WEST, RIGHT INTO R61 TO ABERDEEN TO N9 TO GRAAFF-REINET, RIGHT INTO R61 TO CRADOCK TO COFIMVABA, LEFT INTO TAXIR ANK COFIMVABA AND RETURN VIA THE SAME ROUTE. Q13.MASIPHUMELELE - IDUTYWA -------FROM MASIPHUMELELE TAXI RANK IN POLEKA ROAD, LEFT INTO KOMMETJIE ROAD, LEFT INTO MAIN ROAD, FISH HOEK, TO MUIZENBERG, MAIN RAOD, RIGHT INTO R310, MUIZENBERG, LEFT INTO PRINCE GEORGE DRIVE INTO M5, RIGHT INTO N1 TO BEAUFORT WEST, RIGHT INTO R61 TO ABERDEEN TO N9 TO GRAAFF REINET , RIGHT INTO R61 TO CRADOCK, QUEENSTOWN, LEFT INTO TAXI RANK IN COFIMVABA LEFT TO TSOMO INTO NGQAMAKWE, PASS GCUWA TO THE TAXI RANK AT IDUTYWA AND RETURN ALONG THE SAME ROUTE. OP.8248305. (2) MZAYIWA MADODA M ID NO 7506085771086. (3) DISTRICT: SIMONSTAD. POSTAL ADDRESS: 2496 KANANA ROAD, MASIPHUMELELE, FISHHOEK,

7975 C/O MASI TAXI ASSOCIATION FISH HOEK P O BOX 1400, MASIPHUMELELE, FISH HOEK, 7974. (4) NEW APPLICATION. (5) 1 X 15 PASSENGERS. (6) THE CONVEYANCE OF TAXI PASSENGERS. (7) AUTHORITY: L4.MASIPHUMELELE - NOORDHOEK _____ FROM TAXI RANK IN MASIPHUMELELE INTO POKELA ROAD, LEFT INTO KOMMETJIE ROAD, LEFT AT OU KAAPSE WAY, LEFT INTO DULIER ROAD AT TAXI RANK LONG BEACH MALL VIA NOORDHOEK ALONG NOORDHOEK MAIN ROAD TO INTERSECTION OF MAIN ROAD AND OU KAAPSE WAY, NOORDHOEK AND RETURN. E14.MASIPHUMELELE - FISH HOEK FROM TAXI RANK IN MASIPHUMELELE, INTO POKELA ROAD, LEFT INTO KOMMETJIE ROAD, LEFT INTO MAIN ROAD FISH HOEK, RIGHT INTO DE WAAL ROAD, INTO TAXI RANK AT FISH HOEK AND RETURN AS FOLLOWS: INTO STATION ROAD, LEFT INTO MATN ROAD, RIGHT INTO KOMMETJIE ROAD, RIGHT INTO POKELA ROAD TO TAXI RANK IN MASIPHUMELELE. J99.MASIPHUMELELE - SIMON'S TOWN FROM MASIPHUMELELE TAXI RANK, TURN LEFT KOMMETJIE ROAD ROBOT RIGHT INTO SIMON'S TOWN MAIN ROAD, RIGHT INTO GLEN ROAD JOIN DAGAMA PARK ROAD TO DAGAMA PARK, FIRST AVENUE STRAIGHT TO 14TH AVENUE, RETURN TO DAGAMA PARK ROAD, GLEN ROAD, RIGHT INTO SIMON'S TOWN MAIN ROAD THROUGH TO SIMON'S TOWN STRAIGHT TO SEAFORTH ALONG MAIN ROAD INTO IXIA CRESCENT MURDOCK VALLEY, STRAIGHT TO MILLERSPOINT SMITH WINKELS BAY AND RETURN VIA RED HILL BACK TO MASIPHUMELELE. L56.MASIPHUMELELE - KOMMETJIE FROM TAXI RANK MASIPHUMELELE, RIGHT INTO KOMMETJIE ROAD TO KOMMETJIE MAIN ROAD, LEFT INTO KIRSTEN LAAN, RIGHT INTO TEUBES ROAD JOIN KOMMETJIE MAIN ROAD AND RETURN VIA SCHABROUGH TO MASIPHUMELELE. F98.MASIPHUMELELE - FORT BEAUFORT FROM TAXI RANK IN MASIPHUMELELE, INTO POKALA ROAD, LEFT INTO KOMMETJIE ROAD, LEFT INTO MAIN ROAD FISH HOEK, ALONG MAIN ROAD TO MUIZENBERG, RIGHT INTO R310, LEFT INTO PRINCE GEORGE DRIVE, ONTO M5, RIGHT ONTO NI. ALONG NI TO BEAUFORT WEST, RIGHT ONTO R61 TO ABERDEEN, ONTO N9 TO GRAAF-REINET, RIGHT ONTO R63 TO MAIN ROAD FORT BEAUFORT, LEFT INTO TAXI RANK AT FORT BEAUFORT AND RETURN ALONG THE SAME ROUTE. J75.MASIPHUMELELE - COFIMVABA FROM MASIPHUMELELE TAXI RANK IN POKELA ROAD, LEFT INTO KOMMETJIE ROAD, LEFT INTO MAIN ROAD, FISH HOEK TO MUIZENBERG MAIN ROAD, RIGHT INTO R310, MUIZENBERG, LEFT INTO PRINCE GEORGE DRIVE INTO M5, RIGHT INTO N1 TO BEAUFORT WEST, RIGHT INTO R61 TO ABERDEEN TO N9 TO GRAAFF-REINET, RIGHT INTO R61 TO CRADOCK TO COFIMVABA, LEFT INTO TAXIR ANK COFIMVABA AND RETURN VIA THE SAME ROUTE. Q13.MASIPHUMELELE - IDUTYWA _____ FROM MASIPHUMELELE TAXI RANK IN POLEKA ROAD, LEFT INTO KOMMETJIE

ROAD, LEFT INTO MAIN ROAD, FISH HOEK, TO MUIZENBERG, MAIN RAOD, RIGHT INTO R310, MUIZENBERG, LEFT INTO PRINCE GEORGE DRIVE INTO M5, RIGHT INTO N1 TO BEAUFORT WEST, RIGHT INTO R61 TO ABERDEEN TO N9 ТO GRAAFF REINET , RIGHT INTO R61 TO CRADOCK, QUEENSTOWN, LEFT INTO TAXT RANK IN COFIMVABA LEFT TO TSOMO INTO NGQAMAKWE, PASS GCUWA TO THE TAXI RANK AT IDUTYWA AND RETURN ALONG THE SAME ROUTE. OP.8248306. (2) KUTA MFUNDI M ID NO 7512065488089. (3) DISTRICT: SIMONSTAD. POSTAL ADDRESS: V370 MASIPHUMELELE, SITE 5, FISHHOEK, 7975 C/O MASI TAXI ASSOCIATION FISH HOEK P O BOX 1400, MASIPHUMELELE, FISH HOEK, 7974. (4) NEW APPLICATION. (5) 1 X 15 PASSENGERS. (6) THE CONVEYANCE OF TAXI PASSENGERS. (7) AUTHORITY: L4.MASIPHUMELELE - NOORDHOEK _____ FROM TAXI RANK IN MASIPHUMELELE INTO POKELA ROAD, LEFT INTO KOMMETJIE ROAD. LEFT AT OU KAAPSE WAY, LEFT INTO DULIER ROAD AT TAXI RANK LONG BEACH MALL VIA NOORDHOEK ALONG NOORDHOEK MAIN ROAD TO INTERSECTION OF MAIN ROAD AND OU KAAPSE WAY, NOORDHOEK AND RETURN. E14.MASIPHUMELELE - FISH HOEK _____ FROM TAXI RANK IN MASIPHUMELELE, INTO POKELA ROAD, LEFT INTO KOMMETJIE ROAD, LEFT INTO MAIN ROAD FISH HOEK, RIGHT INTO DE WAAL ROAD, INTO TAXI RANK AT FISH HOEK AND RETURN AS FOLLOWS: INTO STATION ROAD, LEFT INTO MATN ROAD, RIGHT INTO KOMMETJIE ROAD, RIGHT INTO POKELA ROAD TO TAXI RANK IN MASIPHUMELELE. J99.MASIPHUMELELE - SIMON'S TOWN FROM MASIPHUMELELE TAXI RANK, TURN LEFT KOMMETJIE ROAD ROBOT RIGHT INTO SIMON'S TOWN MAIN ROAD, RIGHT INTO GLEN ROAD JOIN DAGAMA PARK ROAD TO DAGAMA PARK, FIRST AVENUE STRAIGHT TO 14TH AVENUE, RETURN TO DAGAMA PARK ROAD, GLEN ROAD, RIGHT INTO SIMON'S TOWN MAIN ROAD THROUGH TO SIMON'S TOWN STRAIGHT TO SEAFORTH ALONG MAIN ROAD INTO IXIA CRESCENT MURDOCK VALLEY, STRAIGHT TO MILLERSPOINT SMITH WINKELS BAY AND RETURN VIA RED HILL BACK ΤO MASIPHUMELELE. L56.MASIPHUMELELE - KOMMETJIE _____ FROM TAXI RANK MASIPHUMELELE, RIGHT INTO KOMMETJIE ROAD TO KOMMETJIE MAIN ROAD, LEFT INTO KIRSTEN LAAN, RIGHT INTO TEUBES ROAD JOIN KOMMETJIE MAIN ROAD AND RETURN VIA SCHABROUGH TO MASIPHUMELELE. F98.MASIPHUMELELE - FORT BEAUFORT _____ FROM TAXI RANK IN MASIPHUMELELE, INTO POKALA ROAD, LEFT INTO KOMMETJIE ROAD, LEFT INTO MAIN ROAD FISH HOEK, ALONG MAIN ROAD TO MUIZENBERG, RIGHT INTO R310, LEFT INTO PRINCE GEORGE DRIVE, ONTO M5, RIGHT ONTO NI. ALONG NI TO BEAUFORT WEST, RIGHT ONTO R61 TO ABERDEEN, ONTO N9 TO GRAAF-REINET, RIGHT ONTO R63 TO MAIN ROAD FORT BEAUFORT, LEFT INTO TAXI RANK AT FORT BEAUFORT AND RETURN ALONG THE SAME ROUTE. J75.MASIPHUMELELE - COFIMVABA

FROM MASIPHUMELELE TAXI RANK IN POKELA ROAD, LEFT INTO KOMMETJIE ROAD, LEFT INTO MAIN ROAD, FISH HOEK TO MUIZENBERG MAIN ROAD, RIGHT INTO R310, MUIZENBERG, LEFT INTO PRINCE GEORGE DRIVE INTO M5, RIGHT INTO N1 TO BEAUFORT WEST, RIGHT INTO R61 TO ABERDEEN TO N9 TO GRAAFF-REINET, RIGHT INTO R61 TO CRADOCK TO COFIMVABA, LEFT INTO TAXIR ANK COFIMVABA AND RETURN VIA THE SAME ROUTE. Q13.MASIPHUMELELE - IDUTYWA ------FROM MASIPHUMELELE TAXI RANK IN POLEKA ROAD, LEFT INTO KOMMETJIE ROAD, LEFT INTO MAIN ROAD, FISH HOEK, TO MUIZENBERG, MAIN RAOD, RIGHT INTO R310, MUIZENBERG, LEFT INTO PRINCE GEORGE DRIVE INTO M5, RIGHT INTO N1 TO BEAUFORT WEST, RIGHT INTO R61 TO ABERDEEN TO N9 TO GRAAFF REINET , RIGHT INTO R61 TO CRADOCK, QUEENSTOWN, LEFT INTO TAXI RANK IN COFIMVABA LEFT TO TSOMO INTO NGQAMAKWE, PASS GCUWA TO THE TAXI RANK AT IDUTYWA AND RETURN ALONG THE SAME ROUTE. OP.8248307. (2) MGAQELWA SIPHIWE S ID NO 7002255638081. (3) DISTRICT: SIMONSTAD. POSTAL ADDRESS: NO.1400 MASEMOLA STREET, MASIPUMELELE, SUNNY DALE, 7975 C/O MASI TAXI ASSOCIATION FISH HOEK P O BOX 1400, MASIPHUMELELE, FISH HOEK, 7974. (4) NEW APPLICATION. (5) 1 X 15 PASSENGERS. (6) THE CONVEYANCE OF TAXI PASSENGERS. (7) AUTHORITY: L4.MASIPHUMELELE - NOORDHOEK FROM TAXI RANK IN MASIPHUMELELE INTO POKELA ROAD, LEFT INTO KOMMETJIE ROAD. LEFT AT OU KAAPSE WAY, LEFT INTO DULIER ROAD AT TAXI RANK LONG BEACH MALL VIA NOORDHOEK ALONG NOORDHOEK MAIN ROAD TO INTERSECTION OF MAIN ROAD AND OU KAAPSE WAY, NOORDHOEK AND RETURN. E14.MASIPHUMELELE - FISH HOEK ------FROM TAXI RANK IN MASIPHUMELELE, INTO POKELA ROAD, LEFT INTO KOMMETJIE ROAD, LEFT INTO MAIN ROAD FISH HOEK, RIGHT INTO DE WAAL ROAD, INTO TAXI RANK AT FISH HOEK AND RETURN AS FOLLOWS: INTO STATION ROAD, LEFT INTO MATN ROAD, RIGHT INTO KOMMETJIE ROAD, RIGHT INTO POKELA ROAD TO TAXI RANK IN MASIPHUMELELE. J99.MASIPHUMELELE - SIMON'S TOWN FROM MASIPHUMELELE TAXI RANK, TURN LEFT KOMMETJIE ROAD ROBOT RIGHT INTO SIMON'S TOWN MAIN ROAD, RIGHT INTO GLEN ROAD JOIN DAGAMA PARK ROAD TO DAGAMA PARK, FIRST AVENUE STRAIGHT TO 14TH AVENUE, RETURN TO DAGAMA PARK ROAD, GLEN ROAD, RIGHT INTO SIMON'S TOWN MAIN ROAD THROUGH TO SIMON'S TOWN STRAIGHT TO SEAFORTH ALONG MAIN ROAD INTO IXIA CRESCENT MURDOCK VALLEY, STRAIGHT TO MILLERSPOINT SMITH WINKELS BAY AND RETURN VIA RED HILL BACK ТΟ MASIPHUMELELE. L56.MASIPHUMELELE - KOMMETJIE -----FROM TAXI RANK MASIPHUMELELE, RIGHT INTO KOMMETJIE ROAD TO KOMMETJIE MAIN ROAD, LEFT INTO KIRSTEN LAAN, RIGHT INTO TEUBES ROAD JOIN KOMMETJIE MAIN ROAD AND RETURN VIA SCHABROUGH TO MASIPHUMELELE.

F98.MASIPHUMELELE - FORT BEAUFORT _____ FROM TAXI RANK IN MASIPHUMELELE, INTO POKALA ROAD, LEFT INTO KOMMETJIE ROAD, LEFT INTO MAIN ROAD FISH HOEK, ALONG MAIN ROAD TO MUIZENBERG, RIGHT INTO R310, LEFT INTO PRINCE GEORGE DRIVE, ONTO M5, RIGHT ONTO NI. ALONG NI TO BEAUFORT WEST, RIGHT ONTO R61 TO ABERDEEN, ONTO N9 TO GRAAF-REINET, RIGHT ONTO R63 TO MAIN ROAD FORT BEAUFORT, LEFT INTO TAXI RANK AT FORT BEAUFORT AND RETURN ALONG THE SAME ROUTE. J75.MASIPHUMELELE - COFIMVABA _____ FROM MASIPHUMELELE TAXI RANK IN POKELA ROAD, LEFT INTO KOMMETJIE ROAD, LEFT INTO MAIN ROAD, FISH HOEK TO MUIZENBERG MAIN ROAD, RIGHT INTO R310, MUIZENBERG, LEFT INTO PRINCE GEORGE DRIVE INTO M5, RIGHT INTO N1 TO BEAUFORT WEST, RIGHT INTO R61 TO ABERDEEN TO N9 TO GRAAFF-REINET, RIGHT INTO R61 TO CRADOCK TO COFIMVABA, LEFT INTO TAXIR ANK COFIMVABA AND RETURN VIA THE SAME ROUTE. Q13.MASIPHUMELELE - IDUTYWA _____ FROM MASIPHUMELELE TAXI RANK IN POLEKA ROAD, LEFT INTO KOMMETJIE ROAD, LEFT INTO MAIN ROAD, FISH HOEK, TO MUIZENBERG, MAIN RAOD, RIGHT INTO R310, MUIZENBERG, LEFT INTO PRINCE GEORGE DRIVE INTO M5, RIGHT INTO N1 TO BEAUFORT WEST, RIGHT INTO R61 TO ABERDEEN TO N9 TO GRAAFF REINET , RIGHT INTO R61 TO CRADOCK, QUEENSTOWN, LEFT TNTO TAXI RANK IN COFIMVABA LEFT TO TSOMO INTO NGQAMAKWE, PASS GCUWA ΤO THE TAXI RANK AT IDUTYWA AND RETURN ALONG THE SAME ROUTE. OP.8248308. (2) MVE RICKY ZANDISILE RZ ID NO 6607275291082. (3) DISTRICT: SIMONSTAD. POSTAL ADDRESS: NO.2807 MYEZO ROAD, MASIPHUMELELE, FISH HOEK, 7995 C/O MASI TAXI ASSOCIATION FISH HOEK P O BOX 1400, MASIPHUMELELE, FISH HOEK, 7974. (4) NEW APPLICATION. (5) 1 X 15 PASSENGERS. (6) THE CONVEYANCE OF TAXI PASSENGERS. (7) AUTHORITY: L4.MASIPHUMELELE - NOORDHOEK _____ FROM TAXI RANK IN MASIPHUMELELE INTO POKELA ROAD, LEFT INTO KOMMETJIE ROAD, LEFT AT OU KAAPSE WAY, LEFT INTO DULIER ROAD AT TAXI RANK LONG BEACH MALL VIA NOORDHOEK ALONG NOORDHOEK MAIN ROAD TO INTERSECTION OF MAIN ROAD AND OU KAAPSE WAY, NOORDHOEK AND RETURN. E14.MASIPHUMELELE - FISH HOEK _____ FROM TAXI RANK IN MASIPHUMELELE, INTO POKELA ROAD, LEFT INTO KOMMETJIE ROAD, LEFT INTO MAIN ROAD FISH HOEK, RIGHT INTO DE WAAL ROAD, INTO TAXI RANK AT FISH HOEK AND RETURN AS FOLLOWS: INTO STATION ROAD, LEFT INTO MAIN ROAD, RIGHT INTO KOMMETJIE ROAD, RIGHT INTO POKELA ROAD TO TAXI RANK IN MASIPHUMELELE. J99.MASIPHUMELELE - SIMON'S TOWN _____ FROM MASIPHUMELELE TAXI RANK, TURN LEFT KOMMETJIE ROAD ROBOT RIGHT INTO SIMON'S TOWN MAIN ROAD, RIGHT INTO GLEN ROAD JOIN DAGAMA PARK ROAD TO DAGAMA PARK, FIRST AVENUE STRAIGHT TO 14TH AVENUE, RETURN TO DAGAMA PARK

ROAD, GLEN ROAD, RIGHT INTO SIMON'S TOWN MAIN ROAD THROUGH TO SIMON'S TOWN STRAIGHT TO SEAFORTH ALONG MAIN ROAD INTO IXIA CRESCENT MURDOCK VALLEY, STRAIGHT TO MILLERSPOINT SMITH WINKELS BAY AND RETURN VIA RED HILL BACK ΤÓ MASIPHUMELELE. L56.MASIPHUMELELE - KOMMETJIE _____. FROM TAXI RANK MASIPHUMELELE, RIGHT INTO KOMMETJIE ROAD TO KOMMETJIE MAIN ROAD, LEFT INTO KIRSTEN LAAN, RIGHT INTO TEUBES ROAD JOIN KOMMETJIE MAIN ROAD AND RETURN VIA SCHABROUGH TO MASIPHUMELELE. F98.MASIPHUMELELE - FORT BEAUFORT -----FROM TAXI RANK IN MASIPHUMELELE, INTO POKALA ROAD, LEFT INTO KOMMETJIE ROAD. LEFT INTO MAIN ROAD FISH HOEK, ALONG MAIN ROAD TO MUIZENBERG, RIGHT INTO R310, LEFT INTO PRINCE GEORGE DRIVE, ONTO M5, RIGHT ONTO NI. ALONG NI TO BEAUFORT WEST, RIGHT ONTO R61 TO ABERDEEN, ONTO N9 TO GRAAF-REINET, RIGHT ONTO R63 TO MAIN ROAD FORT BEAUFORT, LEFT INTO TAXI RANK AT FORT BEAUFORT AND RETURN ALONG THE SAME ROUTE. J75.MASIPHUMELELE - COFIMVABA _____ FROM MASIPHUMELELE TAXI RANK IN POKELA ROAD, LEFT INTO KOMMETJIE ROAD, LEFT INTO MAIN ROAD, FISH HOEK TO MUIZENBERG MAIN ROAD, RIGHT INTO R310, MUIZENBERG, LEFT INTO PRINCE GEORGE DRIVE INTO M5, RIGHT INTO N1 TO BEAUFORT WEST, RIGHT INTO R61 TO ABERDEEN TO N9 TO GRAAFF-REINET, RIGHT INTO R61 TO CRADOCK TO COFIMVABA, LEFT INTO TAXIR ANK COFIMVABA AND RETURN VIA THE SAME ROUTE. Q13.MASIPHUMELELE - IDUTYWA _____ FROM MASIPHUMELELE TAXI RANK IN POLEKA ROAD, LEFT INTO KOMMETJIE ROAD, LEFT INTO MAIN ROAD, FISH HOEK, TO MUIZENBERG, MAIN RAOD, RIGHT INTO R310, MUIZENBERG, LEFT INTO PRINCE GEORGE DRIVE INTO M5, RIGHT INTO N1 TO BEAUFORT WEST, RIGHT INTO R61 TO ABERDEEN TO N9 TO GRAAFF REINET , RIGHT INTO R61 TO CRADOCK, QUEENSTOWN, LEFT INTO TAXI RANK IN COFIMVABA LEFT TO TSOMO INTO NGQAMAKWE, PASS GCUWA TO THE TAXI RANK AT IDUTYWA AND RETURN ALONG THE SAME ROUTE. OP.8248310. (2) BHOSE MZWAKHE M ID NO 7003285942089. (3) DISTRICT: SIMONSTAD. POSTAL ADDRESS: P O BOX 43756, FISHHOEK, 7975 C/O MASI TAXI ASSOCIATION FISH HOEK P O BOX 1400, MASIPHUMELELE, FISH HOEK, 7974. (4) NEW APPLICATION. (5) 1 X 15 PASSENGERS. (6) THE CONVEYANCE OF TAXI PASSENGERS. (7) AUTHORITY: L4.MASIPHUMELELE - NOORDHOEK _____ FROM TAXI RANK IN MASIPHUMELELE INTO POKELA ROAD, LEFT INTO KOMMETJIE ROAD, LEFT AT OU KAAPSE WAY, LEFT INTO DULIER ROAD AT TAXI RANK LONG BEACH MALL VIA NOORDHOEK ALONG NOORDHOEK MAIN ROAD TO INTERSECTION OF MAIN ROAD AND OU KAAPSE WAY, NOORDHOEK AND RETURN. E14.MASIPHUMELELE - FISH HOEK

No. 35484 657

FROM TAXI RANK IN MASIPHUMELELE, INTO POKELA ROAD, LEFT INTO KOMMETJIE ROAD, LEFT INTO MAIN ROAD FISH HOEK, RIGHT INTO DE WAAL ROAD, INTO TAXI RANK AT FISH HOEK AND RETURN AS FOLLOWS: INTO STATION ROAD, LEFT INTO MAIN ROAD, RIGHT INTO KOMMETJIE ROAD, RIGHT INTO POKELA ROAD TO TAXI RANK IN MASIPHUMELELE. J99.MASIPHUMELELE - SIMON'S TOWN FROM MASIPHUMELELE TAXI RANK, TURN LEFT KOMMETJIE ROAD ROBOT RIGHT INTO SIMON'S TOWN MAIN ROAD, RIGHT INTO GLEN ROAD JOIN DAGAMA PARK ROAD TO DAGAMA PARK, FIRST AVENUE STRAIGHT TO 14TH AVENUE, RETURN TO DAGAMA PARK ROAD, GLEN ROAD, RIGHT INTO SIMON'S TOWN MAIN ROAD THROUGH TO SIMON'S TOWN STRAIGHT TO SEAFORTH ALONG MAIN ROAD INTO IXIA CRESCENT MURDOCK VALLEY, STRAIGHT TO MILLERSPOINT SMITH WINKELS BAY AND RETURN VIA RED HILL BACK ΤO MASIPHUMELELE. L56.MASIPHUMELELE - KOMMETJIE FROM TAXI RANK MASIPHUMELELE, RIGHT INTO KOMMETJIE ROAD TO KOMMETJIE MAIN ROAD, LEFT INTO KIRSTEN LAAN, RIGHT INTO TEUBES ROAD JOIN KOMMETJIE MAIN ROAD AND RETURN VIA SCHABROUGH TO MASIPHUMELELE. F98.MASIPHUMELELE - FORT BEAUFORT ------FROM TAXI RANK IN MASIPHUMELELE, INTO POKALA ROAD, LEFT INTO KOMMETJIE ROAD, LEFT INTO MAIN ROAD FISH HOEK, ALONG MAIN ROAD TO MUIZENBERG, RIGHT INTO R310, LEFT INTO PRINCE GEORGE DRIVE, ONTO M5, RIGHT ONTO NI. ALONG NI TO BEAUFORT WEST, RIGHT ONTO R61 TO ABERDEEN, ONTO N9 TO GRAAF-REINET, RIGHT ONTO R63 TO MAIN ROAD FORT BEAUFORT, LEFT INTO TAXI RANK AT FORT BEAUFORT AND RETURN ALONG THE SAME ROUTE. J75.MASIPHUMELELE - COFIMVABA FROM MASIPHUMELELE TAXI RANK IN POKELA ROAD, LEFT INTO KOMMETJIE ROAD, LEFT INTO MAIN ROAD, FISH HOEK TO MUIZENBERG MAIN ROAD, RIGHT INTO R310, MUIZENBERG, LEFT INTO PRINCE GEORGE DRIVE INTO M5, RIGHT INTO N1 TO BEAUFORT WEST, RIGHT INTO R61 TO ABERDEEN TO N9 TO GRAAFF-REINET, RIGHT INTO R61 TO CRADOCK TO COFIMVABA, LEFT INTO TAXIR ANK COFIMVABA AND RETURN VIA THE SAME ROUTE. Q13.MASIPHUMELELE - IDUTYWA _____ FROM MASIPHUMELELE TAXI RANK IN POLEKA ROAD, LEFT INTO KOMMETJIE ROAD, LEFT INTO MAIN ROAD, FISH HOEK, TO MUIZENBERG, MAIN RAOD, RIGHT INTO R310, MUIZENBERG, LEFT INTO PRINCE GEORGE DRIVE INTO M5, RIGHT INTO N1 TO BEAUFORT WEST, RIGHT INTO R61 TO ABERDEEN TO N9 TO GRAAFF REINET , RIGHT INTO R61 TO CRADOCK, QUEENSTOWN, LEFT INTO TAXT RANK IN COFIMVABA LEFT TO TSOMO INTO NGQAMAKWE, PASS GCUWA TO THE TAXI RANK AT IDUTYWA AND RETURN ALONG THE SAME ROUTE. OP.8248312. (2) MGAQELWA SIPHIWE S ID NO 7002255638081. (3) DISTRICT: SIMONSTAD. POSTAL ADDRESS: NO.1400 MASEMOLA STREET, MASIPUMELELE, SUNNY

DALE, 7975 C/O MASI TAXI ASSOCIATION FISH HOEK P O BOX 1400,

MASIPHUMELELE, FISH HOEK, 7974. (4) NEW APPLICATION. (5) 1 X 15 PASSENGERS. (6) THE CONVEYANCE OF TAXI PASSENGERS. (7) AUTHORITY: L4.MASIPHUMELELE - NOORDHOEK _____ FROM TAXI RANK IN MASIPHUMELELE INTO POKELA ROAD, LEFT INTO KOMMETJIE ROAD, LEFT AT OU KAAPSE WAY, LEFT INTO DULIER ROAD AT TAXI RANK LONG BEACH MALL VIA NOORDHOEK ALONG NOORDHOEK MAIN ROAD TO INTERSECTION OF MAIN ROAD AND OU KAAPSE WAY, NOORDHOEK AND RETURN. E14.MASIPHUMELELE - FISH HOEK _____ FROM TAXI RANK IN MASIPHUMELELE, INTO POKELA ROAD, LEFT INTO KOMMETJIE ROAD, LEFT INTO MAIN ROAD FISH HOEK, RIGHT INTO DE WAAL ROAD, INTO TAXI RANK AT FISH HOEK AND RETURN AS FOLLOWS: INTO STATION ROAD, LEFT INTO MATN ROAD, RIGHT INTO KOMMETJIE ROAD, RIGHT INTO POKELA ROAD TO TAXI RANK IN MASIPHUMELELE. J99.MASIPHUMELELE - SIMON'S TOWN FROM MASIPHUMELELE TAXI RANK, TURN LEFT KOMMETJIE ROAD ROBOT RIGHT INTO SIMON'S TOWN MAIN ROAD, RIGHT INTO GLEN ROAD JOIN DAGAMA PARK ROAD TO DAGAMA PARK, FIRST AVENUE STRAIGHT TO 14TH AVENUE, RETURN TO DAGAMA PARK ROAD, GLEN ROAD, RIGHT INTO SIMON'S TOWN MAIN ROAD THROUGH TO SIMON'S TOWN STRAIGHT TO SEAFORTH ALONG MAIN ROAD INTO IXIA CRESCENT MURDOCK VALLEY, STRAIGHT TO MILLERSPOINT SMITH WINKELS BAY AND RETURN VIA RED HILL BACK ТΟ MASIPHUMELELE. L56.MASIPHUMELELE - KOMMETJIE FROM TAXI RANK MASIPHUMELELE, RIGHT INTO KOMMETJIE ROAD TO KOMMETJIE MAIN ROAD, LEFT INTO KIRSTEN LAAN, RIGHT INTO TEUBES ROAD JOIN KOMMETJIE MAIN ROAD AND RETURN VIA SCHABROUGH TO MASIPHUMELELE. F98.MASIPHUMELELE - FORT BEAUFORT ------FROM TAXI RANK IN MASIPHUMELELE, INTO POKALA ROAD, LEFT INTO KOMMETJIE ROAD, LEFT INTO MAIN ROAD FISH HOEK, ALONG MAIN ROAD TO MUIZENBERG, RIGHT INTO R310, LEFT INTO PRINCE GEORGE DRIVE, ONTO M5, RIGHT ONTO NI. ALONG NI TO BEAUFORT WEST, RIGHT ONTO R61 TO ABERDEEN, ONTO N9 TO GRAAF-REINET, RIGHT ONTO R63 TO MAIN ROAD FORT BEAUFORT, LEFT INTO TAXI RANK AT FORT BEAUFORT AND RETURN ALONG THE SAME ROUTE. J75.MASIPHUMELELE - COFIMVABA _____ FROM MASIPHUMELELE TAXI RANK IN POKELA ROAD, LEFT INTO KOMMETJIE ROAD, LEFT INTO MAIN ROAD, FISH HOEK TO MUIZENBERG MAIN ROAD, RIGHT INTO R310, MUIZENBERG, LEFT INTO PRINCE GEORGE DRIVE INTO M5, RIGHT INTO N1 TO BEAUFORT WEST, RIGHT INTO R61 TO ABERDEEN TO N9 TO GRAAFF-REINET, RIGHT INTO R61 TO CRADOCK TO COFIMVABA, LEFT INTO TAXIR ANK COFIMVABA AND RETURN VIA THE SAME ROUTE. Q13.MASIPHUMELELE - IDUTYWA _____ FROM MASIPHUMELELE TAXI RANK IN POLEKA ROAD, LEFT INTO KOMMETJIE ROAD, LEFT INTO MAIN ROAD, FISH HOEK, TO MUIZENBERG, MAIN RAOD, RIGHT

INTO R310, MUIZENBERG, LEFT INTO PRINCE GEORGE DRIVE INTO M5, RIGHT INTO N1 TO BEAUFORT WEST, RIGHT INTO R61 TO ABERDEEN TO N9 TO GRAAFF REINET , RIGHT INTO R61 TO CRADOCK, QUEENSTOWN, LEFT INTO TAXI RANK IN COFIMVABA LEFT TO TSOMO INTO NGOAMAKWE, PASS GCUWA TO THE TAXI RANK AT IDUTYWA AND RETURN ALONG THE SAME ROUTE. OP.8248314. (2) MAWISA LUDWE L ID NO 7406016133086. (3) DISTRICT: SIMONSTAD. POSTAL ADDRESS: 2417 MASEMOLA STREET, MASIPHUMELELE, FISHHOEK, 7975 C/O MASI TAXI ASSOCIATION FISH HOEK P O BOX 1400, MASIPHUMELELE, FISH HOEK, 7974. (4) NEW APPLICATION. (5) 1 X 15 PASSENGERS. (6) THE CONVEYANCE OF TAXI PASSENGERS. (7) AUTHORITY: L4.MASIPHUMELELE - NOORDHOEK FROM TAXI RANK IN MASIPHUMELELE INTO POKELA ROAD, LEFT INTO KOMMETJIE ROAD, LEFT AT OU KAAPSE WAY, LEFT INTO DULIER ROAD AT TAXI RANK LONG BEACH MALL VIA NOORDHOEK ALONG NOORDHOEK MAIN ROAD TO INTERSECTION OF MAIN ROAD AND OU KAAPSE WAY, NOORDHOEK AND RETURN. E14.MASIPHUMELELE - FISH HOEK _____ FROM TAXI RANK IN MASIPHUMELELE, INTO POKELA ROAD, LEFT INTO KOMMETJIE ROAD, LEFT INTO MAIN ROAD FISH HOEK, RIGHT INTO DE WAAL ROAD, INTO TAXI RANK AT FISH HOEK AND RETURN AS FOLLOWS: INTO STATION ROAD, LEFT INTO MAIN ROAD, RIGHT INTO KOMMETJIE ROAD, RIGHT INTO POKELA ROAD TO TAXI RANK IN MASIPHUMELELE. J99.MASIPHUMELELE - SIMON'S TOWN -----FROM MASIPHUMELELE TAXI RANK, TURN LEFT KOMMETJIE ROAD ROBOT RIGHT INTO SIMON'S TOWN MAIN ROAD, RIGHT INTO GLEN ROAD JOIN DAGAMA PARK ROAD TO DAGAMA PARK, FIRST AVENUE STRAIGHT TO 14TH AVENUE, RETURN TO DAGAMA PARK ROAD, GLEN ROAD, RIGHT INTO SIMON'S TOWN MAIN ROAD THROUGH TO SIMON'S TOWN STRAIGHT TO SEAFORTH ALONG MAIN ROAD INTO IXIA CRESCENT MURDOCK VALLEY, STRAIGHT TO MILLERSPOINT SMITH WINKELS BAY AND RETURN VIA RED HILL BACK ΤO MASIPHUMELELE. L56.MASIPHUMELELE - KOMMETJIE _____ FROM TAXI RANK MASIPHUMELELE, RIGHT INTO KOMMETJIE ROAD TO KOMMETJIE MAIN ROAD, LEFT INTO KIRSTEN LAAN, RIGHT INTO TEUBES ROAD JOIN KOMMETJIE MAIN ROAD AND RETURN VIA SCHABROUGH TO MASIPHUMELELE. F98.MASIPHUMELELE - FORT BEAUFORT _____ FROM TAXI RANK IN MASIPHUMELELE, INTO POKALA ROAD, LEFT INTO KOMMETJIE ROAD, LEFT INTO MAIN ROAD FISH HOEK, ALONG MAIN ROAD TO MUIZENBERG, RIGHT INTO R310, LEFT INTO PRINCE GEORGE DRIVE, ONTO M5, RIGHT ONTO NI. ALONG NI TO BEAUFORT WEST, RIGHT ONTO R61 TO ABERDEEN, ONTO N9 TO GRAAF-REINET, RIGHT ONTO R63 TO MAIN ROAD FORT BEAUFORT, LEFT INTO TAXI RANK AT FORT BEAUFORT AND RETURN ALONG THE SAME ROUTE. J75.MASIPHUMELELE - COFIMVABA _____ FROM MASIPHUMELELE TAXI RANK IN POKELA ROAD, LEFT INTO KOMMETJIE ROAD,

LEFT

INTO MAIN ROAD, FISH HOEK TO MUIZENBERG MAIN ROAD, RIGHT INTO R310, MUIZENBERG, LEFT INTO PRINCE GEORGE DRIVE INTO M5, RIGHT INTO N1 TO BEAUFORT WEST, RIGHT INTO R61 TO ABERDEEN TO N9 TO GRAAFF-REINET, RIGHT INTO R61 TO CRADOCK TO COFIMVABA, LEFT INTO TAXIR ANK COFIMVABA AND RETURN VIA THE SAME ROUTE. Q13.MASIPHUMELELE - IDUTYWA _____ FROM MASIPHUMELELE TAXI RANK IN POLEKA ROAD, LEFT INTO KOMMETJIE ROAD, LEFT INTO MAIN ROAD, FISH HOEK, TO MUIZENBERG, MAIN RAOD, RIGHT INTO R310, MUIZENBERG, LEFT INTO PRINCE GEORGE DRIVE INTO M5, RIGHT INTO N1 TO BEAUFORT WEST, RIGHT INTO R61 TO ABERDEEN TO N9 TO GRAAFF REINET , RIGHT INTO R61 TO CRADOCK, QUEENSTOWN, LEFT INTO TAXI TO TSOMO INTO NGQAMAKWE, PASS GCUWA TO RANK IN COFIMVABA LEFT THE TAXI RANK AT IDUTYWA AND RETURN ALONG THE SAME ROUTE. OP.8248315. (2) QABA PHOPHO JOHN PJ ID NO 5302055465087. (3) DISTRICT: SIMONSTAD. POSTAL ADDRESS: P.O. BOX 1428, SUN VALLEY, FISH HOEK, 7975 C/O MASI TAXI ASSOCIATION FISH HOEK P O BOX 1400, MASIPHUMELELE, FISH HOEK, 7974. (4) NEW APPLICATION. (5) 1 X 15 PASSENGERS. (6) THE CONVEYANCE OF TAXI PASSENGERS. (7) AUTHORITY: L4.MASIPHUMELELE - NOORDHOEK _____ FROM TAXI RANK IN MASIPHUMELELE INTO POKELA ROAD, LEFT INTO KOMMETJIE ROAD, LEFT AT OU KAAPSE WAY, LEFT INTO DULIER ROAD AT TAXI RANK LONG BEACH MALL VIA NOORDHOEK ALONG NOORDHOEK MAIN ROAD TO INTERSECTION OF MAIN ROAD AND OU KAAPSE WAY, NOORDHOEK AND RETURN. E14.MASIPHUMELELE - FISH HOEK _____ FROM TAXI RANK IN MASIPHUMELELE, INTO POKELA ROAD, LEFT INTO KOMMETJIE ROAD, LEFT INTO MAIN ROAD FISH HOEK, RIGHT INTO DE WAAL ROAD, INTO TAXI RANK AT FISH HOEK AND RETURN AS FOLLOWS: INTO STATION ROAD, LEFT INTO MAIN ROAD, RIGHT INTO KOMMETJIE ROAD, RIGHT INTO POKELA ROAD TO TAXI RANK IN MASIPHUMELELE. J99.MASIPHUMELELE - SIMON'S TOWN _____ FROM MASIPHUMELELE TAXI RANK, TURN LEFT KOMMETJIE ROAD ROBOT RIGHT INTO SIMON'S TOWN MAIN ROAD, RIGHT INTO GLEN ROAD JOIN DAGAMA PARK ROAD TO DAGAMA PARK, FIRST AVENUE STRAIGHT TO 14TH AVENUE, RETURN TO DAGAMA PARK ROAD, GLEN ROAD, RIGHT INTO SIMON'S TOWN MAIN ROAD THROUGH TO SIMON'S TOWN STRAIGHT TO SEAFORTH ALONG MAIN ROAD INTO IXIA CRESCENT MURDOCK VALLEY, STRAIGHT TO MILLERSPOINT SMITH WINKELS BAY AND RETURN VIA RED HILL BACK ТO MASTPHUMELELE. L56.MASIPHUMELELE - KOMMETJIE _____ FROM TAXI RANK MASIPHUMELELE, RIGHT INTO KOMMETJIE ROAD TO KOMMETJIE MAIN ROAD, LEFT INTO KIRSTEN LAAN, RIGHT INTO TEUBES ROAD JOIN KOMMETJIE MAIN ROAD AND RETURN VIA SCHABROUGH TO MASIPHUMELELE. F98.MASIPHUMELELE - FORT BEAUFORT

FROM TAXI RANK IN MASIPHUMELELE, INTO POKALA ROAD, LEFT INTO KOMMETJIE ROAD, LEFT INTO MAIN ROAD FISH HOEK, ALONG MAIN ROAD TO MUIZENBERG, RIGHT INTO R310, LEFT INTO PRINCE GEORGE DRIVE, ONTO M5, RIGHT ONTO NI. ALONG NI TO BEAUFORT WEST, RIGHT ONTO R61 TO ABERDEEN, ONTO N9 TO GRAAF-REINET, RIGHT ONTO R63 TO MAIN ROAD FORT BEAUFORT, LEFT INTO TAXI RANK AT FORT BEAUFORT AND RETURN ALONG THE SAME ROUTE. J75.MASIPHUMELELE - COFIMVABA -----FROM MASIPHUMELELE TAXI RANK IN POKELA ROAD, LEFT INTO KOMMETJIE ROAD, LEFT INTO MAIN ROAD, FISH HOEK TO MUIZENBERG MAIN ROAD, RIGHT INTO R310, MUIZENBERG, LEFT INTO PRINCE GEORGE DRIVE INTO M5, RIGHT INTO N1 TO BEAUFORT WEST, RIGHT INTO R61 TO ABERDEEN TO N9 TO GRAAFF-REINET, RIGHT INTO R61 TO CRADOCK TO COFIMVABA, LEFT INTO TAXIR ANK COFIMVABA AND RETURN VIA THE SAME ROUTE. Q13.MASIPHUMELELE - IDUTYWA _____ _ _ _ _ _ . FROM MASIPHUMELELE TAXI RANK IN POLEKA ROAD, LEFT INTO KOMMETJIE ROAD, LEFT INTO MAIN ROAD, FISH HOEK, TO MUIZENBERG, MAIN RAOD, RIGHT INTO R310, MUIZENBERG, LEFT INTO PRINCE GEORGE DRIVE INTO M5, RIGHT INTO N1 TO BEAUFORT WEST, RIGHT INTO R61 TO ABERDEEN TO N9 ΤO GRAAFF REINET , RIGHT INTO R61 TO CRADOCK, QUEENSTOWN, LEFT INTO TAXI RANK IN COFIMVABA LEFT TO TSOMO INTO NGQAMAKWE, PASS GCUWA ТΟ THE TAXI RANK AT IDUTYWA AND RETURN ALONG THE SAME ROUTE. OP.8248316. (2) NKOMOMBINI FUNGILE GODFREY G ID NO 6103065876084. (3) DISTRICT: SIMONSTAD. POSTAL ADDRESS: P.O. BOX 1428, SUN VALLEY, FISHHOEK, 7975 C/O MASI TAXI ASSOCIATION FISH HOEK P O BOX 1400, MASIPHUMELELE, FISH HOEK, 7974. (4) NEW APPLICATION. (5) 1 X 15 PASSENGERS. (6) THE CONVEYANCE OF TAXI PASSENGERS. (7) AUTHORITY: L4.MASIPHUMELELE - NOORDHOEK -----FROM TAXI RANK IN MASIPHUMELELE INTO POKELA ROAD, LEFT INTO KOMMETJIE ROAD, LEFT AT OU KAAPSE WAY, LEFT INTO DULIER ROAD AT TAXI RANK LONG BEACH MALL VIA NOORDHOEK ALONG NOORDHOEK MAIN ROAD TO INTERSECTION OF MAIN ROAD AND OU KAAPSE WAY, NOORDHOEK AND RETURN. E14.MASIPHUMELELE - FISH HOEK FROM TAXI RANK IN MASIPHUMELELE, INTO POKELA ROAD, LEFT INTO KOMMETJIE ROAD, LEFT INTO MAIN ROAD FISH HOEK, RIGHT INTO DE WAAL ROAD, INTO TAXI RANK AT FISH HOEK AND RETURN AS FOLLOWS: INTO STATION ROAD, LEFT INTO MAIN ROAD, RIGHT INTO KOMMETJIE ROAD, RIGHT INTO POKELA ROAD TO TAXI RANK IN MASIPHUMELELE. J99.MASIPHUMELELE - SIMON'S TOWN FROM MASIPHUMELELE TAXI RANK, TURN LEFT KOMMETJIE ROAD ROBOT RIGHT INTO SIMON'S TOWN MAIN ROAD, RIGHT INTO GLEN ROAD JOIN DAGAMA PARK ROAD TO DAGAMA PARK, FIRST AVENUE STRAIGHT TO 14TH AVENUE, RETURN TO DAGAMA PARK ROAD, GLEN ROAD, RIGHT INTO SIMON'S TOWN MAIN ROAD THROUGH TO SIMON'S

TOWN

STRAIGHT TO SEAFORTH ALONG MAIN ROAD INTO IXIA CRESCENT MURDOCK VALLEY, STRAIGHT TO MILLERSPOINT SMITH WINKELS BAY AND RETURN VIA RED HILL BACK ΤO MASIPHUMELELE. L56.MASIPHUMELELE - KOMMETJIE _____ FROM TAXI RANK MASIPHUMELELE, RIGHT INTO KOMMETJIE ROAD TO KOMMETJIE MAIN ROAD, LEFT INTO KIRSTEN LAAN, RIGHT INTO TEUBES ROAD JOIN KOMMETJIE MAIN ROAD AND RETURN VIA SCHABROUGH TO MASIPHUMELELE. F98.MASIPHUMELELE - FORT BEAUFORT _____ FROM TAXI RANK IN MASIPHUMELELE, INTO POKALA ROAD, LEFT INTO KOMMETJIE ROAD, LEFT INTO MAIN ROAD FISH HOEK, ALONG MAIN ROAD TO MUIZENBERG, RIGHT INTO R310, LEFT INTO PRINCE GEORGE DRIVE, ONTO M5, RIGHT ONTO NI. ALONG NI TO BEAUFORT WEST, RIGHT ONTO R61 TO ABERDEEN, ONTO N9 TO GRAAF-REINET, RIGHT ONTO R63 TO MAIN ROAD FORT BEAUFORT, LEFT INTO TAXI RANK AT FORT BEAUFORT AND RETURN ALONG THE SAME ROUTE. J75.MASIPHUMELELE - COFIMVABA _____ FROM MASIPHUMELELE TAXI RANK IN POKELA ROAD, LEFT INTO KOMMETJIE ROAD, LEFT INTO MAIN ROAD, FISH HOEK TO MUIZENBERG MAIN ROAD, RIGHT INTO R310, MUIZENBERG, LEFT INTO PRINCE GEORGE DRIVE INTO M5, RIGHT INTO N1 TO BEAUFORT WEST, RIGHT INTO R61 TO ABERDEEN TO N9 TO GRAAFF-REINET, RIGHT INTO R61 TO CRADOCK TO COFIMVABA, LEFT INTO TAXIR ANK COFIMVABA AND RETURN VIA THE SAME ROUTE. 013.MASIPHUMELELE - IDUTYWA _____ FROM MASIPHUMELELE TAXI RANK IN POLEKA ROAD, LEFT INTO KOMMETJIE ROAD, LEFT INTO MAIN ROAD, FISH HOEK, TO MUIZENBERG, MAIN RAOD, RIGHT INTO R310, MUIZENBERG, LEFT INTO PRINCE GEORGE DRIVE INTO M5, RIGHT INTO N1 TO BEAUFORT WEST, RIGHT INTO R61 TO ABERDEEN TO N9 ΤO GRAAFF REINET , RIGHT INTO R61 TO CRADOCK, QUEENSTOWN, LEFT INTO TAXT RANK IN COFIMVABA LEFT TO TSOMO INTO NGQAMAKWE, PASS GCUWA TO THE TAXI RANK AT IDUTYWA AND RETURN ALONG THE SAME ROUTE. OP.8248317. (2) MAWISA LUDWE L ID NO 7406016133086. (3) DISTRICT: SIMONSTAD. POSTAL ADDRESS: 2417 MASEMOLA STREET, MASIPHUMELELE, FISHHOEK, 7975 C/O MASI TAXI ASSOCIATION FISH HOEK P O BOX 1400, MASIPHUMELELE, FISH HOEK, 7974. (4) NEW APPLICATION. (5) 1 X 15 PASSENGERS. (6) THE CONVEYANCE OF TAXI PASSENGERS. (7) AUTHORITY: L4.MASIPHUMELELE - NOORDHOEK ------FROM TAXI RANK IN MASIPHUMELELE INTO POKELA ROAD, LEFT INTO KOMMETJIE ROAD, LEFT AT OU KAAPSE WAY, LEFT INTO DULIER ROAD AT TAXI RANK LONG BEACH MALL VIA NOORDHOEK ALONG NOORDHOEK MAIN ROAD TO INTERSECTION OF MAIN ROAD AND OU KAAPSE WAY, NOORDHOEK AND RETURN. E14.MASIPHUMELELE - FISH HOEK _____ FROM TAXI RANK IN MASIPHUMELELE, INTO POKELA ROAD, LEFT INTO KOMMETJIE ROAD, LEFT INTO MAIN ROAD FISH HOEK, RIGHT INTO DE WAAL ROAD, INTO TAXI

RANK AT FISH HOEK AND RETURN AS FOLLOWS: INTO STATION ROAD, LEFT INTO MAIN ROAD, RIGHT INTO KOMMETJIE ROAD, RIGHT INTO POKELA ROAD TO TAXI RANK IN MASIPHUMELELE. J99.MASIPHUMELELE - SIMON'S TOWN FROM MASIPHUMELELE TAXI RANK, TURN LEFT KOMMETJIE ROAD ROBOT RIGHT INTO SIMON'S TOWN MAIN ROAD, RIGHT INTO GLEN ROAD JOIN DAGAMA PARK ROAD TO DAGAMA PARK, FIRST AVENUE STRAIGHT TO 14TH AVENUE, RETURN TO DAGAMA PARK ROAD, GLEN ROAD, RIGHT INTO SIMON'S TOWN MAIN ROAD THROUGH TO SIMON'S TOWN STRAIGHT TO SEAFORTH ALONG MAIN ROAD INTO IXIA CRESCENT MURDOCK VALLEY, STRAIGHT TO MILLERSPOINT SMITH WINKELS BAY AND RETURN VIA RED HILL BACK ТО MASIPHUMELELE. L56.MASIPHUMELELE - KOMMETJIE _____ FROM TAXI RANK MASIPHUMELELE, RIGHT INTO KOMMETJIE ROAD TO KOMMETJIE MAIN ROAD, LEFT INTO KIRSTEN LAAN, RIGHT INTO TEUBES ROAD JOIN KOMMETJIE MAIN ROAD AND RETURN VIA SCHABROUGH TO MASIPHUMELELE. F98.MASIPHUMELELE - FORT BEAUFORT _____ FROM TAXI RANK IN MASIPHUMELELE, INTO POKALA ROAD, LEFT INTO KOMMETJIE ROAD. LEFT INTO MAIN ROAD FISH HOEK, ALONG MAIN ROAD TO MUIZENBERG, RIGHT INTO R310, LEFT INTO PRINCE GEORGE DRIVE, ONTO M5, RIGHT ONTO NI. ALONG NI TO BEAUFORT WEST, RIGHT ONTO R61 TO ABERDEEN, ONTO N9 TO GRAAF-REINET, RIGHT ONTO R63 TO MAIN ROAD FORT BEAUFORT, LEFT INTO TAXI RANK AT FORT BEAUFORT AND RETURN ALONG THE SAME ROUTE. J75.MASIPHUMELELE - COFIMVABA _____ FROM MASIPHUMELELE TAXI RANK IN POKELA ROAD, LEFT INTO KOMMETJIE ROAD, LEFT INTO MAIN ROAD, FISH HOEK TO MUIZENBERG MAIN ROAD, RIGHT INTO R310, MUIZENBERG, LEFT INTO PRINCE GEORGE DRIVE INTO M5, RIGHT INTO N1 TO BEAUFORT WEST, RIGHT INTO R61 TO ABERDEEN TO N9 TO GRAAFF-REINET, RIGHT INTO R61 TO CRADOCK TO COFIMVABA, LEFT INTO TAXIR ANK COFIMVABA AND RETURN VIA THE SAME ROUTE. Q13.MASIPHUMELELE - IDUTYWA ------FROM MASIPHUMELELE TAXI RANK IN POLEKA ROAD, LEFT INTO KOMMETJIE ROAD, LEFT INTO MAIN ROAD, FISH HOEK, TO MUIZENBERG, MAIN RAOD, RIGHT INTO R310, MUIZENBERG, LEFT INTO PRINCE GEORGE DRIVE INTO M5, RIGHT INTO N1 TO BEAUFORT WEST, RIGHT INTO R61 TO ABERDEEN TO N9 TO GRAAFF REINET , RIGHT INTO R61 TO CRADOCK, QUEENSTOWN, LEFT INTO TAXT RANK IN COFIMVABA LEFT TO TSOMO INTO NGQAMAKWE, PASS GCUWA TO THE TAXI RANK AT IDUTYWA AND RETURN ALONG THE SAME ROUTE. OP.8248318. (2) JEZILE LUNGILE L ID NO 7003215776086. (3) DISTRICT: SIMONSTAD. POSTAL ADDRESS: 2906 KOLOBE ROAD, MASIPHUMELELE, FISH HOEK, 7975 C/O MASI TAXI ASSOCIATION FISH HOEK P O BOX 1400, MASIPHUMELELE, FISH HOEK, 7974. (4) NEW APPLICATION. (5) 1 X 15 PASSENGERS. (6) THE CONVEYANCE OF TAXI PASSENGERS. (7) AUTHORITY: L4.MASIPHUMELELE - NOORDHOEK

_____ FROM TAXI RANK IN MASIPHUMELELE INTO POKELA ROAD, LEFT INTO KOMMETJIE ROAD, LEFT AT OU KAAPSE WAY, LEFT INTO DULIER ROAD AT TAXI RANK LONG BEACH MALL VIA NOORDHOEK ALONG NOORDHOEK MAIN ROAD TO INTERSECTION OF MAIN ROAD AND OU KAAPSE WAY, NOORDHOEK AND RETURN. E14.MASIPHUMELELE - FISH HOEK _____ FROM TAXI RANK IN MASIPHUMELELE, INTO POKELA ROAD, LEFT INTO KOMMETJIE ROAD, LEFT INTO MAIN ROAD FISH HOEK, RIGHT INTO DE WAAL ROAD, INTO TAXI RANK AT FISH HOEK AND RETURN AS FOLLOWS: INTO STATION ROAD, LEFT INTO MAIN ROAD, RIGHT INTO KOMMETJIE ROAD, RIGHT INTO POKELA ROAD TO TAXI RANK IN MASIPHUMELELE. J99.MASIPHUMELELE - SIMON'S TOWN ------FROM MASIPHUMELELE TAXI RANK, TURN LEFT KOMMETJIE ROAD ROBOT RIGHT INTO SIMON'S TOWN MAIN ROAD, RIGHT INTO GLEN ROAD JOIN DAGAMA PARK ROAD TO DAGAMA PARK, FIRST AVENUE STRAIGHT TO 14TH AVENUE, RETURN TO DAGAMA PARK ROAD, GLEN ROAD, RIGHT INTO SIMON'S TOWN MAIN ROAD THROUGH TO SIMON'S TOWN STRAIGHT TO SEAFORTH ALONG MAIN ROAD INTO IXIA CRESCENT MURDOCK VALLEY, STRAIGHT TO MILLERSPOINT SMITH WINKELS BAY AND RETURN VIA RED HILL BACK ТΟ MASIPHUMELELE. L56.MASIPHUMELELE - KOMMETJIE ------FROM TAXI RANK MASIPHUMELELE, RIGHT INTO KOMMETJIE ROAD TO KOMMETJIE MAIN ROAD, LEFT INTO KIRSTEN LAAN, RIGHT INTO TEUBES ROAD JOIN KOMMETJIE MAIN ROAD AND RETURN VIA SCHABROUGH TO MASIPHUMELELE. F98.MASIPHUMELELE - FORT BEAUFORT _____ FROM TAXI RANK IN MASIPHUMELELE, INTO POKALA ROAD, LEFT INTO KOMMETJIE ROAD, LEFT INTO MAIN ROAD FISH HOEK, ALONG MAIN ROAD TO MUIZENBERG, RIGHT INTO R310, LEFT INTO PRINCE GEORGE DRIVE, ONTO M5, RIGHT ONTO NI. ALONG NI TO BEAUFORT WEST, RIGHT ONTO R61 TO ABERDEEN, ONTO N9 TO GRAAF-REINET, RIGHT ONTO R63 TO MAIN ROAD FORT BEAUFORT, LEFT INTO TAXI RANK AT FORT BEAUFORT AND RETURN ALONG THE SAME ROUTE. J75.MASIPHUMELELE - COFIMVABA _____ FROM MASIPHUMELELE TAXI RANK IN POKELA ROAD, LEFT INTO KOMMETJIE ROAD, LEFT INTO MAIN ROAD, FISH HOEK TO MUIZENBERG MAIN ROAD, RIGHT INTO R310, MUIZENBERG, LEFT INTO PRINCE GEORGE DRIVE INTO M5, RIGHT INTO N1 TO BEAUFORT WEST, RIGHT INTO R61 TO ABERDEEN TO N9 TO GRAAFF-REINET, RIGHT INTO R61 TO CRADOCK TO COFIMVABA, LEFT INTO TAXIR ANK COFIMVABA AND RETURN VIA THE SAME ROUTE. Q13.MASIPHUMELELE - IDUTYWA FROM MASIPHUMELELE TAXI RANK IN POLEKA ROAD, LEFT INTO KOMMETJIE ROAD, LEFT INTO MAIN ROAD, FISH HOEK, TO MUIZENBERG, MAIN RAOD, RIGHT INTO R310, MUIZENBERG, LEFT INTO PRINCE GEORGE DRIVE INTO M5, RIGHT INTO N1 TO BEAUFORT WEST, RIGHT INTO R61 TO ABERDEEN TO N9 TO

GRAAFF REINET , RIGHT INTO R61 TO CRADOCK, QUEENSTOWN, LEFT INTO TAXT RANK IN COFIMVABA LEFT TO TSOMO INTO NGQAMAKWE, PASS GCUWA TO THE TAXI RANK AT IDUTYWA AND RETURN ALONG THE SAME ROUTE. OP.8248319. (2) NJOBE SIPHIWO PHILLEMON SP ID NO 7703256018088. (3) DISTRICT: SIMONSTAD. POSTAL ADDRESS: 120 PETSU STREET, MASIPHUMELELE, FISH HOEK, 7975 C/O MASI TAXI ASSOCIATION FISH HOEK P O BOX 1400, MASIPHUMELELE, FISH HOEK, 7974. (4) NEW APPLICATION. (5) 1 X 15 PASSENGERS. (6) THE CONVEYANCE OF TAXI PASSENGERS. (7) AUTHORITY: L4.MASIPHUMELELE - NOORDHOEK _____ FROM TAXI RANK IN MASIPHUMELELE INTO POKELA ROAD, LEFT INTO KOMMETJIE ROAD. LEFT AT OU KAAPSE WAY, LEFT INTO DULIER ROAD AT TAXI RANK LONG BEACH MALL VIA NOORDHOEK ALONG NOORDHOEK MAIN ROAD TO INTERSECTION OF MAIN ROAD AND OU KAAPSE WAY, NOORDHOEK AND RETURN. E14.MASIPHUMELELE - FISH HOEK -------FROM TAXI RANK IN MASIPHUMELELE, INTO POKELA ROAD, LEFT INTO KOMMETJIE ROAD, LEFT INTO MAIN ROAD FISH HOEK, RIGHT INTO DE WAAL ROAD, INTO TAXI RANK AT FISH HOEK AND RETURN AS FOLLOWS: INTO STATION ROAD, LEFT INTO MATN ROAD, RIGHT INTO KOMMETJIE ROAD, RIGHT INTO POKELA ROAD TO TAXI RANK IN MASIPHUMELELE. J99.MASIPHUMELELE - SIMON'S TOWN FROM MASIPHUMELELE TAXI RANK, TURN LEFT KOMMETJIE ROAD ROBOT RIGHT INTO SIMON'S TOWN MAIN ROAD, RIGHT INTO GLEN ROAD JOIN DAGAMA PARK ROAD TO DAGAMA PARK, FIRST AVENUE STRAIGHT TO 14TH AVENUE, RETURN TO DAGAMA PARK ROAD, GLEN ROAD, RIGHT INTO SIMON'S TOWN MAIN ROAD THROUGH TO SIMON'S TOWN STRAIGHT TO SEAFORTH ALONG MAIN ROAD INTO IXIA CRESCENT MURDOCK VALLEY, STRAIGHT TO MILLERSPOINT SMITH WINKELS BAY AND RETURN VIA RED HILL BACK ΤO MASIPHUMELELE. L56.MASIPHUMELELE - KOMMETJIE ------FROM TAXI RANK MASIPHUMELELE, RIGHT INTO KOMMETJIE ROAD TO KOMMETJIE MAIN ROAD, LEFT INTO KIRSTEN LAAN, RIGHT INTO TEUBES ROAD JOIN KOMMETJIE MAIN ROAD AND RETURN VIA SCHABROUGH TO MASIPHUMELELE. F98.MASIPHUMELELE - FORT BEAUFORT _____ FROM TAXI RANK IN MASIPHUMELELE, INTO POKALA ROAD, LEFT INTO KOMMETJIE ROAD, LEFT INTO MAIN ROAD FISH HOEK, ALONG MAIN ROAD TO MUIZENBERG, RIGHT INTO R310, LEFT INTO PRINCE GEORGE DRIVE, ONTO M5, RIGHT ONTO NI. ALONG NI TO BEAUFORT WEST, RIGHT ONTO R61 TO ABERDEEN, ONTO N9 TO GRAAF-REINET, RIGHT ONTO R63 TO MAIN ROAD FORT BEAUFORT, LEFT INTO TAXI RANK AT FORT BEAUFORT AND RETURN ALONG THE SAME ROUTE. J75.MASIPHUMELELE - COFIMVABA -------FROM MASIPHUMELELE TAXI RANK IN POKELA ROAD, LEFT INTO KOMMETJIE ROAD, LEFT INTO MAIN ROAD, FISH HOEK TO MUIZENBERG MAIN ROAD, RIGHT INTO R310,

MUIZENBERG, LEFT INTO PRINCE GEORGE DRIVE INTO M5, RIGHT INTO N1 TO BEAUFORT WEST, RIGHT INTO R61 TO ABERDEEN TO N9 TO GRAAFF-REINET, RIGHT INTO R61 TO CRADOCK TO COFIMVABA, LEFT INTO TAXIR ANK COFIMVABA AND RETURN VIA THE SAME ROUTE. Q13.MASIPHUMELELE - IDUTYWA _____ ____ FROM MASIPHUMELELE TAXI RANK IN POLEKA ROAD, LEFT INTO KOMMETJIE ROAD, LEFT INTO MAIN ROAD, FISH HOEK, TO MUIZENBERG, MAIN RAOD, RIGHT INTO R310, MUIZENBERG, LEFT INTO PRINCE GEORGE DRIVE INTO M5, RIGHT INTO N1 TO BEAUFORT WEST, RIGHT INTO R61 TO ABERDEEN TO N9 TO GRAAFF REINET , RIGHT INTO R61 TO CRADOCK, QUEENSTOWN, LEFT INTO TAXI RANK IN COFIMVABA LEFT TO TSOMO INTO NGQAMAKWE, PASS GCUWA TO THE TAXI RANK AT IDUTYWA AND RETURN ALONG THE SAME ROUTE. OP.8248321. (2) KHALIPHA WISEMAN THEMBINKOSI WT ID NO 5801017695087. (3) DISTRICT: SIMONSTAD. POSTAL ADDRESS: 2455 MASEMOLA ROAD, MASIPHUMELELE, FISHHOEK, 7975 C/O MASI TAXI ASSOCIATION FISH HOEK P O BOX 1400, MASIPHUMELELE, FISH HOEK, 7974. (4) NEW APPLICATION. (5) 1 X 15 PASSENGERS. (6) THE CONVEYANCE OF TAXI PASSENGERS. (7) AUTHORITY: L4.MASIPHUMELELE - NOORDHOEK _____ FROM TAXI RANK IN MASIPHUMELELE INTO POKELA ROAD, LEFT INTO KOMMETJIE ROAD, LEFT AT OU KAAPSE WAY, LEFT INTO DULIER ROAD AT TAXI RANK LONG BEACH MALL VIA NOORDHOEK ALONG NOORDHOEK MAIN ROAD TO INTERSECTION OF MAIN ROAD AND OU KAAPSE WAY, NOORDHOEK AND RETURN. E14.MASIPHUMELELE - FISH HOEK _____ FROM TAXI RANK IN MASIPHUMELELE, INTO POKELA ROAD, LEFT INTO KOMMETJIE ROAD, LEFT INTO MAIN ROAD FISH HOEK, RIGHT INTO DE WAAL ROAD, INTO TAXI RANK AT FISH HOEK AND RETURN AS FOLLOWS: INTO STATION ROAD, LEFT INTO MATN ROAD, RIGHT INTO KOMMETJIE ROAD, RIGHT INTO POKELA ROAD TO TAXI RANK IN MASIPHUMELELE. J99.MASIPHUMELELE - SIMON'S TOWN FROM MASIPHUMELELE TAXI RANK, TURN LEFT KOMMETJIE ROAD ROBOT RIGHT INTO SIMON'S TOWN MAIN ROAD, RIGHT INTO GLEN ROAD JOIN DAGAMA PARK ROAD TO DAGAMA PARK, FIRST AVENUE STRAIGHT TO 14TH AVENUE, RETURN TO DAGAMA PARK ROAD, GLEN ROAD, RIGHT INTO SIMON'S TOWN MAIN ROAD THROUGH TO SIMON'S TOWN STRAIGHT TO SEAFORTH ALONG MAIN ROAD INTO IXIA CRESCENT MURDOCK VALLEY, STRAIGHT TO MILLERSPOINT SMITH WINKELS BAY AND RETURN VIA RED HILL BACK ТО MASIPHUMELELE. L56.MASIPHUMELELE - KOMMETJIE ------FROM TAXI RANK MASIPHUMELELE, RIGHT INTO KOMMETJIE ROAD TO KOMMETJIE MAIN ROAD, LEFT INTO KIRSTEN LAAN, RIGHT INTO TEUBES ROAD JOIN KOMMETJIE MAIN ROAD AND RETURN VIA SCHABROUGH TO MASIPHUMELELE. F98.MASIPHUMELELE - FORT BEAUFORT -----FROM TAXI RANK IN MASIPHUMELELE, INTO POKALA ROAD, LEFT INTO KOMMETJIE ROAD,

LEFT INTO MAIN ROAD FISH HOEK, ALONG MAIN ROAD TO MUIZENBERG, RIGHT INTO

No. 35484 667

R310, LEFT INTO PRINCE GEORGE DRIVE, ONTO M5, RIGHT ONTO NI. ALONG NI TO BEAUFORT WEST, RIGHT ONTO R61 TO ABERDEEN, ONTO N9 TO GRAAF-REINET, RIGHT ONTO R63 TO MAIN ROAD FORT BEAUFORT, LEFT INTO TAXI RANK AT FORT BEAUFORT AND RETURN ALONG THE SAME ROUTE. J75.MASIPHUMELELE - COFIMVABA _____. FROM MASIPHUMELELE TAXI RANK IN POKELA ROAD, LEFT INTO KOMMETJIE ROAD, LEFT INTO MAIN ROAD, FISH HOEK TO MUIZENBERG MAIN ROAD, RIGHT INTO R310, MUIZENBERG, LEFT INTO PRINCE GEORGE DRIVE INTO M5, RIGHT INTO N1 TO BEAUFORT WEST, RIGHT INTO R61 TO ABERDEEN TO N9 TO GRAAFF-REINET, RIGHT INTO R61 TO CRADOCK TO COFIMVABA, LEFT INTO TAXIR ANK COFIMVABA AND RETURN VIA THE SAME ROUTE. Q13.MASIPHUMELELE - IDUTYWA _____ FROM MASIPHUMELELE TAXI RANK IN POLEKA ROAD, LEFT INTO KOMMETJIE ROAD, LEFT INTO MAIN ROAD, FISH HOEK, TO MUIZENBERG, MAIN RAOD, RIGHT INTO R310, MUIZENBERG, LEFT INTO PRINCE GEORGE DRIVE INTO M5, RIGHT INTO N1 TO BEAUFORT WEST, RIGHT INTO R61 TO ABERDEEN TO N9 ΤO GRAAFF REINET , RIGHT INTO R61 TO CRADOCK, QUEENSTOWN, LEFT INTO TAXT RANK IN COFIMVABA LEFT TO TSOMO INTO NGQAMAKWE, PASS GCUWA TO THE TAXI RANK AT IDUTYWA AND RETURN ALONG THE SAME ROUTE. OP.8248322. (2) NTSENDWANA SGEBENTSHU DAVID SD ID NO 5705165803080. (3) DISTRICT: SIMONSTAD. POSTAL ADDRESS: P O BOX 43756, FISHHOEK, 7975 C/O MASI TAXI ASSOCIATION FISH HOEK P O BOX 1400, MASIPHUMELELE, FISH HOEK, 7974. (4) NEW APPLICATION. (5) 1 X 15 PASSENGERS. (6) THE CONVEYANCE OF TAXI PASSENGERS. (7) AUTHORITY: L4.MASIPHUMELELE - NOORDHOEK _____ FROM TAXI RANK IN MASIPHUMELELE INTO POKELA ROAD, LEFT INTO KOMMETJIE ROAD, LEFT AT OU KAAPSE WAY, LEFT INTO DULIER ROAD AT TAXI RANK LONG BEACH MALL VIA NOORDHOEK ALONG NOORDHOEK MAIN ROAD TO INTERSECTION OF MAIN ROAD AND OU KAAPSE WAY, NOORDHOEK AND RETURN. E14.MASIPHUMELELE - FISH HOEK _____ FROM TAXI RANK IN MASIPHUMELELE, INTO POKELA ROAD, LEFT INTO KOMMETJIE ROAD, LEFT INTO MAIN ROAD FISH HOEK, RIGHT INTO DE WAAL ROAD, INTO TAXI RANK AT FISH HOEK AND RETURN AS FOLLOWS: INTO STATION ROAD, LEFT INTO MAIN ROAD, RIGHT INTO KOMMETJIE ROAD, RIGHT INTO POKELA ROAD TO TAXI RANK IN MASTPHUMELELE. J99.MASIPHUMELELE - SIMON'S TOWN _____ FROM MASIPHUMELELE TAXI RANK, TURN LEFT KOMMETJIE ROAD ROBOT RIGHT INTO SIMON'S TOWN MAIN ROAD, RIGHT INTO GLEN ROAD JOIN DAGAMA PARK ROAD TO DAGAMA PARK, FIRST AVENUE STRAIGHT TO 14TH AVENUE, RETURN TO DAGAMA PARK ROAD, GLEN ROAD, RIGHT INTO SIMON'S TOWN MAIN ROAD THROUGH TO SIMON'S TOWN STRAIGHT TO SEAFORTH ALONG MAIN ROAD INTO IXIA CRESCENT MURDOCK VALLEY, STRAIGHT TO MILLERSPOINT SMITH WINKELS BAY AND RETURN VIA RED HILL BACK

ТО

668 No. 35484

MASIPHUMELELE. L56.MASIPHUMELELE - KOMMETJIE _____ FROM TAXI RANK MASIPHUMELELE, RIGHT INTO KOMMETJIE ROAD TO KOMMETJIE MAIN ROAD, LEFT INTO KIRSTEN LAAN, RIGHT INTO TEUBES ROAD JOIN KOMMETJIE MAIN ROAD AND RETURN VIA SCHABROUGH TO MASIPHUMELELE. F98.MASIPHUMELELE - FORT BEAUFORT FROM TAXI RANK IN MASIPHUMELELE, INTO POKALA ROAD, LEFT INTO KOMMETJIE ROAD, LEFT INTO MAIN ROAD FISH HOEK, ALONG MAIN ROAD TO MUIZENBERG, RIGHT INTO R310, LEFT INTO PRINCE GEORGE DRIVE, ONTO M5, RIGHT ONTO NI. ALONG NI TO BEAUFORT WEST, RIGHT ONTO R61 TO ABERDEEN, ONTO N9 TO GRAAF-REINET, RIGHT ONTO R63 TO MAIN ROAD FORT BEAUFORT, LEFT INTO TAXI RANK AT FORT BEAUFORT AND RETURN ALONG THE SAME ROUTE. J75.MASIPHUMELELE - COFIMVABA FROM MASIPHUMELELE TAXI RANK IN POKELA ROAD, LEFT INTO KOMMETJIE ROAD, LEFT INTO MAIN ROAD, FISH HOEK TO MUIZENBERG MAIN ROAD, RIGHT INTO R310, MUIZENBERG, LEFT INTO PRINCE GEORGE DRIVE INTO M5, RIGHT INTO N1 TO BEAUFORT WEST, RIGHT INTO R61 TO ABERDEEN TO N9 TO GRAAFF-REINET, RIGHT INTO R61 TO CRADOCK TO COFIMVABA, LEFT INTO TAXIR ANK COFIMVABA AND RETURN VIA THE SAME ROUTE. Q13.MASIPHUMELELE - IDUTYWA _____ FROM MASIPHUMELELE TAXI RANK IN POLEKA ROAD, LEFT INTO KOMMETJIE ROAD, LEFT INTO MAIN ROAD, FISH HOEK, TO MUIZENBERG, MAIN RAOD, RIGHT INTO R310, MUIZENBERG, LEFT INTO PRINCE GEORGE DRIVE INTO M5, RIGHT INTO N1 TO BEAUFORT WEST, RIGHT INTO R61 TO ABERDEEN TO N9 TO GRAAFF REINET , RIGHT INTO R61 TO CRADOCK, QUEENSTOWN, LEFT INTO TAXI RANK IN COFIMVABA LEFT TO TSOMO INTO NGQAMAKWE, PASS GCUWA TO THE TAXI RANK AT IDUTYWA AND RETURN ALONG THE SAME ROUTE. OP.8248324. (2) MBEDE MNCEDISI M ID NO 7406125829087. (3) DISTRICT: SIMONSTAD. POSTAL ADDRESS: 3213 MASEMOLA STREET, MASIPHUMELELE, FISH HOEK, 7975 C/O MASI TAXI ASSOCIATION FISH HOEK P O BOX 1400, MASIPHUMELELE, FISH HOEK, 7974. (4) NEW APPLICATION. (5) 1 X 15 PASSENGERS. (6) THE CONVEYANCE OF TAXI PASSENGERS. (7) AUTHORITY: L4.MASIPHUMELELE - NOORDHOEK _____ FROM TAXI RANK IN MASIPHUMELELE INTO POKELA ROAD, LEFT INTO KOMMETJIE ROAD, LEFT AT OU KAAPSE WAY, LEFT INTO DULIER ROAD AT TAXI RANK LONG BEACH MALL VIA NOORDHOEK ALONG NOORDHOEK MAIN ROAD TO INTERSECTION OF MAIN ROAD AND OU KAAPSE WAY, NOORDHOEK AND RETURN. E14.MASIPHUMELELE - FISH HOEK _____ FROM TAXI RANK IN MASIPHUMELELE, INTO POKELA ROAD, LEFT INTO KOMMETJIE ROAD, LEFT INTO MAIN ROAD FISH HOEK, RIGHT INTO DE WAAL ROAD, INTO TAXI RANK AT FISH HOEK AND RETURN AS FOLLOWS: INTO STATION ROAD, LEFT INTO MAIN ROAD, RIGHT INTO KOMMETJIE ROAD, RIGHT INTO POKELA ROAD TO TAXI RANK IN

MASIPHUMELELE. J99.MASIPHUMELELE - SIMON'S TOWN _____ FROM MASIPHUMELELE TAXI RANK, TURN LEFT KOMMETJIE ROAD ROBOT RIGHT INTO SIMON'S TOWN MAIN ROAD, RIGHT INTO GLEN ROAD JOIN DAGAMA PARK ROAD TO DAGAMA PARK, FIRST AVENUE STRAIGHT TO 14TH AVENUE, RETURN TO DAGAMA PARK ROAD, GLEN ROAD, RIGHT INTO SIMON'S TOWN MAIN ROAD THROUGH TO SIMON'S TOWN STRAIGHT TO SEAFORTH ALONG MAIN ROAD INTO IXIA CRESCENT MURDOCK VALLEY, STRAIGHT TO MILLERSPOINT SMITH WINKELS BAY AND RETURN VIA RED HILL BACK ТО MASIPHUMELELE. L56.MASIPHUMELELE - KOMMETJIE _____ FROM TAXI RANK MASIPHUMELELE, RIGHT INTO KOMMETJIE ROAD TO KOMMETJIE MAIN ROAD, LEFT INTO KIRSTEN LAAN, RIGHT INTO TEUBES ROAD JOIN KOMMETJIE MAIN ROAD AND RETURN VIA SCHABROUGH TO MASIPHUMELELE. F98.MASIPHUMELELE - FORT BEAUFORT _____ FROM TAXI RANK IN MASIPHUMELELE, INTO POKALA ROAD, LEFT INTO KOMMETJIE ROAD, LEFT INTO MAIN ROAD FISH HOEK, ALONG MAIN ROAD TO MUIZENBERG, RIGHT INTO R310, LEFT INTO PRINCE GEORGE DRIVE, ONTO M5, RIGHT ONTO NI. ALONG NI TO BEAUFORT WEST, RIGHT ONTO R61 TO ABERDEEN, ONTO N9 TO GRAAF-REINET, RIGHT ONTO R63 TO MAIN ROAD FORT BEAUFORT, LEFT INTO TAXI RANK AT FORT BEAUFORT AND RETURN ALONG THE SAME ROUTE. J75.MASIPHUMELELE - COFIMVABA FROM MASIPHUMELELE TAXI RANK IN POKELA ROAD, LEFT INTO KOMMETJIE ROAD, LEFT INTO MAIN ROAD, FISH HOEK TO MUIZENBERG MAIN ROAD, RIGHT INTO R310, MUIZENBERG, LEFT INTO PRINCE GEORGE DRIVE INTO M5, RIGHT INTO N1 TO BEAUFORT WEST, RIGHT INTO R61 TO ABERDEEN TO N9 TO GRAAFF-REINET, RIGHT INTO R61 TO CRADOCK TO COFIMVABA, LEFT INTO TAXIR ANK COFIMVABA AND RETURN VIA THE SAME ROUTE. Q13.MASIPHUMELELE - IDUTYWA _____ FROM MASIPHUMELELE TAXI RANK IN POLEKA ROAD, LEFT INTO KOMMETJIE ROAD, LEFT INTO MAIN ROAD, FISH HOEK, TO MUIZENBERG, MAIN RAOD, RIGHT INTO R310, MUIZENBERG, LEFT INTO PRINCE GEORGE DRIVE INTO M5, RIGHT INTO N1 TO BEAUFORT WEST, RIGHT INTO R61 TO ABERDEEN TO N9 ΤO GRAAFF REINET , RIGHT INTO R61 TO CRADOCK, QUEENSTOWN, LEFT INTO TAXI RANK IN COFIMVABA LEFT TO TSOMO INTO NGQAMAKWE, PASS GCUWA ΤO THE TAXI RANK AT IDUTYWA AND RETURN ALONG THE SAME ROUTE. OP.8248327. (2) NYABASHE BONGANI B ID NO 6912246084081. (3) DISTRICT: SIMONSTAD. POSTAL ADDRESS: ROOM 1740 MASEMULA ROAD, MASIPHUMELELE, SUNNYDALE, 7975 C/O MASI TAXI ASSOCIATION FISH HOEK P O BOX 1400, MASIPHUMELELE, FISH HOEK, 7974. (4) NEW APPLICATION. (5) 1 X 15 PASSENGERS. (6) THE CONVEYANCE OF TAXI PASSENGERS. (7) AUTHORITY: L4.MASIPHUMELELE - NOORDHOEK _____ FROM TAXI RANK IN MASIPHUMELELE INTO POKELA ROAD, LEFT INTO KOMMETJIE

G12-080082-C

ROAD,

LEFT AT OU KAAPSE WAY, LEFT INTO DULIER ROAD AT TAXI RANK LONG BEACH MALL VIA NOORDHOEK ALONG NOORDHOEK MAIN ROAD TO INTERSECTION OF MAIN ROAD AND OU KAAPSE WAY, NOORDHOEK AND RETURN. E14.MASIPHUMELELE - FISH HOEK FROM TAXI RANK IN MASIPHUMELELE, INTO POKELA ROAD, LEFT INTO KOMMETJIE ROAD, LEFT INTO MAIN ROAD FISH HOEK, RIGHT INTO DE WAAL ROAD, INTO TAXI RANK AT FISH HOEK AND RETURN AS FOLLOWS: INTO STATION ROAD, LEFT INTO MAIN ROAD, RIGHT INTO KOMMETJIE ROAD, RIGHT INTO POKELA ROAD TO TAXI RANK IN MASIPHUMELELE. J99.MASIPHUMELELE - SIMON'S TOWN _____ FROM MASIPHUMELELE TAXI RANK, TURN LEFT KOMMETJIE ROAD ROBOT RIGHT INTO SIMON'S TOWN MAIN ROAD, RIGHT INTO GLEN ROAD JOIN DAGAMA PARK ROAD TO DAGAMA PARK, FIRST AVENUE STRAIGHT TO 14TH AVENUE, RETURN TO DAGAMA PARK ROAD, GLEN ROAD, RIGHT INTO SIMON'S TOWN MAIN ROAD THROUGH TO SIMON'S TOWN STRAIGHT TO SEAFORTH ALONG MAIN ROAD INTO IXIA CRESCENT MURDOCK VALLEY, STRAIGHT TO MILLERSPOINT SMITH WINKELS BAY AND RETURN VIA RED HILL BACK ТΟ MASIPHUMELELE. L56.MASIPHUMELELE - KOMMETJIE _____ FROM TAXI RANK MASIPHUMELELE, RIGHT INTO KOMMETJIE ROAD TO KOMMETJIE MAIN ROAD, LEFT INTO KIRSTEN LAAN, RIGHT INTO TEUBES ROAD JOIN KOMMETJIE MAIN ROAD AND RETURN VIA SCHABROUGH TO MASIPHUMELELE. F98.MASIPHUMELELE - FORT BEAUFORT _____ FROM TAXI RANK IN MASIPHUMELELE, INTO POKALA ROAD, LEFT INTO KOMMETJIE ROAD. LEFT INTO MAIN ROAD FISH HOEK, ALONG MAIN ROAD TO MUIZENBERG, RIGHT INTO R310, LEFT INTO PRINCE GEORGE DRIVE, ONTO M5, RIGHT ONTO NI. ALONG NI TO BEAUFORT WEST, RIGHT ONTO R61 TO ABERDEEN, ONTO N9 TO GRAAF-REINET, RIGHT ONTO R63 TO MAIN ROAD FORT BEAUFORT, LEFT INTO TAXI RANK AT FORT BEAUFORT AND RETURN ALONG THE SAME ROUTE. J75.MASIPHUMELELE - COFIMVABA _____ FROM MASIPHUMELELE TAXI RANK IN POKELA ROAD, LEFT INTO KOMMETJIE ROAD, LEFT INTO MAIN ROAD, FISH HOEK TO MUIZENBERG MAIN ROAD, RIGHT INTO R310, MUIZENBERG, LEFT INTO PRINCE GEORGE DRIVE INTO M5, RIGHT INTO N1 TO BEAUFORT WEST, RIGHT INTO R61 TO ABERDEEN TO N9 TO GRAAFF-REINET, RIGHT INTO R61 TO CRADOCK TO COFIMVABA, LEFT INTO TAXIR ANK COFIMVABA AND RETURN VIA THE SAME ROUTE. Q13.MASIPHUMELELE - IDUTYWA _____ FROM MASIPHUMELELE TAXI RANK IN POLEKA ROAD, LEFT INTO KOMMETJIE ROAD, LEFT INTO MAIN ROAD, FISH HOEK, TO MUIZENBERG, MAIN RAOD, RIGHT INTO R310, MUIZENBERG, LEFT INTO PRINCE GEORGE DRIVE INTO M5, RIGHT INTO N1 TO BEAUFORT WEST, RIGHT INTO R61 TO ABERDEEN TO N9 TO GRAAFF REINET , RIGHT INTO R61 TO CRADOCK, QUEENSTOWN, LEFT INTO TAXI RANK IN COFIMVABA LEFT TO TSOMO INTO NGQAMAKWE, PASS GCUWA TO

THE TAXI RANK AT IDUTYWA AND RETURN ALONG THE SAME ROUTE. OP.8248329. (2) PHUMZILE MGIBISELI P ID NO 7203165944086. (3) DISTRICT: SIMONSTAD. POSTAL ADDRESS: 1747 POKELA ROAD, MASIPHUMELELE, FISH HOEK, 7975 C/O MASI TAXI ASSOCIATION FISH HOEK P O BOX 1400, MASIPHUMELELE, FISH HOEK, 7974. (4) NEW APPLICATION. (5) 1 X 15 PASSENGERS. (6) THE CONVEYANCE OF TAXI PASSENGERS. (7) AUTHORITY: L4.MASIPHUMELELE - NOORDHOEK _____ FROM TAXI RANK IN MASIPHUMELELE INTO POKELA ROAD, LEFT INTO KOMMETJIE ROAD, LEFT AT OU KAAPSE WAY, LEFT INTO DULIER ROAD AT TAXI RANK LONG BEACH MALL VIA NOORDHOEK ALONG NOORDHOEK MAIN ROAD TO INTERSECTION OF MAIN ROAD AND OU KAAPSE WAY, NOORDHOEK AND RETURN. E14.MASIPHUMELELE - FISH HOEK _____ FROM TAXI RANK IN MASIPHUMELELE, INTO POKELA ROAD, LEFT INTO KOMMETJIE ROAD, LEFT INTO MAIN ROAD FISH HOEK, RIGHT INTO DE WAAL ROAD, INTO TAXI RANK AT FISH HOEK AND RETURN AS FOLLOWS: INTO STATION ROAD, LEFT INTO MATN ROAD, RIGHT INTO KOMMETJIE ROAD, RIGHT INTO POKELA ROAD TO TAXI RANK IN MASIPHUMELELE. J99.MASIPHUMELELE - SIMON'S TOWN _____ FROM MASIPHUMELELE TAXI RANK, TURN LEFT KOMMETJIE ROAD ROBOT RIGHT INTO SIMON'S TOWN MAIN ROAD, RIGHT INTO GLEN ROAD JOIN DAGAMA PARK ROAD TO DAGAMA PARK, FIRST AVENUE STRAIGHT TO 14TH AVENUE, RETURN TO DAGAMA PARK ROAD, GLEN ROAD, RIGHT INTO SIMON'S TOWN MAIN ROAD THROUGH TO SIMON'S TOWN STRAIGHT TO SEAFORTH ALONG MAIN ROAD INTO IXIA CRESCENT MURDOCK VALLEY, STRAIGHT TO MILLERSPOINT SMITH WINKELS BAY AND RETURN VIA RED HILL BACK ΤO MASIPHUMELELE. L56.MASIPHUMELELE - KOMMETJIE _____ FROM TAXI RANK MASIPHUMELELE, RIGHT INTO KOMMETJIE ROAD TO KOMMETJIE MAIN ROAD, LEFT INTO KIRSTEN LAAN, RIGHT INTO TEUBES ROAD JOIN KOMMETJIE MAIN ROAD AND RETURN VIA SCHABROUGH TO MASIPHUMELELE. F98.MASIPHUMELELE - FORT BEAUFORT -----FROM TAXI RANK IN MASIPHUMELELE, INTO POKALA ROAD, LEFT INTO KOMMETJIE ROAD, LEFT INTO MAIN ROAD FISH HOEK, ALONG MAIN ROAD TO MUIZENBERG, RIGHT INTO R310, LEFT INTO PRINCE GEORGE DRIVE, ONTO M5, RIGHT ONTO NI. ALONG NI TO BEAUFORT WEST, RIGHT ONTO R61 TO ABERDEEN, ONTO N9 TO GRAAF-REINET, RIGHT ONTO R63 TO MAIN ROAD FORT BEAUFORT, LEFT INTO TAXI RANK AT FORT BEAUFORT AND RETURN ALONG THE SAME ROUTE. J75.MASIPHUMELELE - COFIMVABA FROM MASIPHUMELELE TAXI RANK IN POKELA ROAD, LEFT INTO KOMMETJIE ROAD, LEFT INTO MAIN ROAD, FISH HOEK TO MUIZENBERG MAIN ROAD, RIGHT INTO R310, MUIZENBERG, LEFT INTO PRINCE GEORGE DRIVE INTO M5, RIGHT INTO N1 TO BEAUFORT WEST, RIGHT INTO R61 TO ABERDEEN TO N9 TO GRAAFF-REINET, RIGHT INTO R61 TO CRADOCK TO COFIMVABA, LEFT INTO TAXIR ANK COFIMVABA AND RETURN

VIA THE SAME ROUTE.

Q13.MASIPHUMELELE - IDUTYWA _____ FROM MASIPHUMELELE TAXI RANK IN POLEKA ROAD, LEFT INTO KOMMETJIE ROAD, LEFT INTO MAIN ROAD, FISH HOEK, TO MUIZENBERG, MAIN RAOD, RIGHT INTO R310, MUIZENBERG, LEFT INTO PRINCE GEORGE DRIVE INTO M5, RIGHT INTO N1 TO BEAUFORT WEST, RIGHT INTO R61 TO ABERDEEN TO N9 TO GRAAFF REINET , RIGHT INTO R61 TO CRADOCK, QUEENSTOWN, LEFT INTO TAXT RANK IN COFIMVABA LEFT TO TSOMO INTO NGQAMAKWE, PASS GCUWA TO THE TAXI RANK AT IDUTYWA AND RETURN ALONG THE SAME ROUTE. OP.8248350. (2) DE WET ZARIAH Z ID NO 7411130227087. (3) DISTRICT: WYNBERG. POSTAL ADDRESS: 3 HERBA ROAD, WOODLANDS, MITCHELL'S PLAIN, 7785. (4) NEW APPLICATION. (5) 1 X 13 PASSENGERS. (6) THE CONVEYANCE OF TAXI PASSENGERS. (7) AUTHORITY: 90 RONDO SQUARE MITCHELLS PLAIN - LENTEGEUR STATION FROM TAXI RANK AT RONDO SQUARE MITCHELLS PLAIN, RIGHT INTO 3RD AVE, RIGHT INTO KATDORING STREET, RIGHT INTO SPINE ROAD, LEFT INTO MERRYDALE ROAD, RIGHT IN TO CARAVELLE ROAD, RIGHT INTO WELTEVREDEN ROAD, RIGHT INTO CEDARS ROAD, LEFT INTO PARK AVE, RIGHT INTO DAGBREEK AVE, LEFT INTO MORGENSTER ROAD, INTO WESTGATE MALL, FROM WESTGATE MALL LEFT INTO MORGENSTER ROAD, LEFT INTO MITCHELLS PLAIN AVE, RIGHT INTO EROS WAY, STRAIGHT ACROSS INTO SNAPDRAGON WAY, RIGHT INTO MERRYDALE AVE TO LENTEGEUR RAILWAY STATION AND RETURN ALONG THE SAME ROUTE. OP.8248361. (2) HENDRIKS FRIKKIE F ID NO 7010135191080. (3) DISTRICT: PIKETBERG. POSTAL ADDRESS: KRISTALLAAN 4, NOORDHOEK, LAAIPLEK, 7365. (4) NEW APPLICATION. (5) 1 X 16 PASSENGERS. (6) THE CONVEYANCE OF TAXI PASSENGERS. (7) AUTHORITY: A19 LAAIPLEK - VREDENBURG _____ FROM NEPTUNE STREET LAAIPLEK RIGHT INTO ALMA AVE RIGHT INTO KERK STREET LEFT INTO JAMESON STREET RIGHT INTO R27 RIGHT INTO R399 TILL VELDDRIF ROAD VREDENBURG STRAIGHT INTO SALDANHA ROAD RIGHT INTO STEPHEN STREET LEFT INTO MARK STREET INTO JACOB SADIE STREET TILL TAXI RANK AT VREDENBURG AND RETURN ALONG THE SAME ROUTE. LAAIPLEK - CAPE TOWN _____ FROM TAXI RANK IN LAAIPLEK, LEFT IN CHURCH STREET, INTO MAIN ROAD, TO THE R27, ALONG THE R27, (WEST COAST ROAD) WHICH BECOMES OTTO DU PLESIS DRIVE, WHICH BECOMES MARINE DRIVE, LEFT INTO TABLE BAY BOULEVARD, LEFT INTO OSWALD PIROW ROAD, RIGHT INTO TOP DECK CAPE TOWN RAILWAY STATION AND RETURN ALONG THE SAME ROUTE. NOORDHOEK - LAAIPLEK _____ VANAF TAXI STAANPLEK LAAIPLEK, LINKS IN ALMALAAN, LINKS IN MERINASTRAAT, REGS IN WATSONIASTRAAT, LINKS IN ASTERSTRAAT, REGS IN HEIDE SINGLE, LINKS ΙN TULPSTRAAT, LINKS IN NEMESIASTRAAT, REGS IN ARISTEASTRAAT, LINKS IN

ALMALAAN, REGS IN KERKSTRAAT, LINKS IN JAMESON STRAAT EN TERUG OOR DIESELFDE ROETE. NOORDHOEK - VELDDRIF -------VANAF TAXI STAANPLEK LAAIPLEK NOORDHOEK, LINKS IN ALMALAAN, LINKS IN MERINASTRAAT, REGS IN WATSONIASTRAAT, LINKS IN ASTERSTRAAT, REGS IN HEIDE SINGEL, LINKS IN TULPSTRAAT, LINKS IN NEMESIASTRAAT, REGS IN ARISTEASTRAAT, LINKS IN ALMALAAN, LINKS IN KERKSTRAAT, REGS IN HOOFWEG, LINKS IN JAMESON STRAAT EN TERUG OOR DIESELFDE ROETE. CHARTER SERVICE _____ FROM PICK UP POINTS WITH A RADIUS OF 150 KILOMETERS FROM HIS RESIDENTIAL ADDRESS AT KRISTALLAAN 4, NOORDHOEK, LAAIPLEK, 7365 TO POINTS WITHIN THE RSA AND RETRN. OP.8248362. (2) RUITERS ALFRED LODEWYK AL ID NO 5905275184088. (3) DISTRICT: PIKETBERG. POSTAL ADDRESS: ERIC STREET 26, NOORDHOEK, VELDDRIF, 7365. (4) NEW APPLICATION. (5) 1 X 16 PASSENGERS. (6) THE CONVEYANCE OF TAXI PASSENGERS. (7) AUTHORITY: LAAIPLEK - CAPE TOWN _____ FROM TAXI RANK IN LAAIPLEK LEFT IN CHURCH STREET, INTO MAIN ROAD, TO THE R27, ALONG THE R27 (WEST COAST) ROAD WHICH BECOMES OTTO DU PLESIS DRIVE, WHICH BECOMES MARINE DRIVE, LEFT INTO TABLE BAY BOULEVARD, LEFT INTO OSWALD PIROW ROAD, RIGHT INTO TOP DECK CAPE TOWN RAILWAY STATION AND RETURN ALONG THE SAME ROUTE. A19 LAAIPLEK - VREDENBURG _____ FROM NEPTUNE STREET LAAIPLEK RIGHT INTO ALMA AVE RIGHT INTO KERK STREET LEFT INTO JAMESON STREET RIGHT INTO R27 RIGHT INTO R399 TILL VELDDRIF ROAD VREDENBURG STRAIGHT INTO SALDANHA ROAD RIGHT INTO STEPHEN STREET LEFT TNTO MARK STREET INTO JACOB SADIE STREET TILL TAXI RANK AT VREDENBURG AND RETURN ALONG THE SAME ROUTE. NOORDHOEK - LAAIPLEK _____ VANAF TAXI STAANPLEK LAAIPLEK LINKS IN ALMALAAN, LINKS IN MERINASTRAAT, REGS IN WATSONIASTRAAT LINKS ASTERSTRAAT, REGS IN HEIDE SINGEL, LINKS IN TULPSTRAAT, LINKS IN NEMESIASTRAAT, REGS IN ARISTEASTRAAT, LINKS IN ALMALAAN, REGS IN KERKSTRAAT, LINKS IN JAMESON STRAAT EN TERUG OOR DIESELFDE ROETE. NOORDHOEK - VELDDRIF ------VANAF TAXI STAANPLEK LAAIPLEK NOORDHOEK, LINKS IN ALMALAAN, LINKS IN MERINASTRAAT REGS IN WATSONIASTRAAT, LINKS IN ASTERSTRAAT, REGS IN HEIDE SINGEL, LINKS IN TULPSTRAAT, LINKS IN NEMESIASTRAAT, REGS IN ARISTEASTRAAT, LINKS IN ALMALAAN, LIKS IN KERKSTRAAT, REGS IN HOOFWEG, LINKS IN JAMESONSTRAAT EN TERUG OOR DIESELFDE ROETE.

OP.8248363. (2) HENDRIKS FRIKKIE F ID NO 7010135191080. (3) DISTRICT: PIKETBERG. POSTAL ADDRESS: KRISTALLAAN 4, NOORDHOEK, LAAIPLEK, 7365. (4) NEW APPLICATION. (5) 1 X 16 PASSENGERS. (6) THE CONVEYANCE OF TAXI PASSENGERS. (7) AUTHORITY: LAAIPLEK - CAPE TOWN _____ FROM TAXI RANK IN LAAIPLEK LEFT IN CHURCH STREET, INTO MAIN ROAD, TO THE R27, ALONG THE R27 (WEST COAST) ROAD WHICH BECOMES OTTO DU PLESIS DRIVE, WHICH BECOMES MARINE DRIVE, LEFT INTO TABLE BAY BOULEVARD, LEFT INTO OSWALD PIROW ROAD, RIGHT INTO TOP DECK CAPE TOWN RAILWAY STATION AND RETURN ALONG THE SAME ROUTE. A19 LAAIPLEK - VREDENBURG FROM NEPTUNE STREET LAAIPLEK RIGHT INTO ALMA AVE RIGHT INTO KERK STREET LEFT INTO JAMESON STREET RIGHT INTO R27 RIGHT INTO R399 TILL VELDDRIF ROAD VREDENBURG STRAIGHT INTO SALDANHA ROAD RIGHT INTO STEPHEN STREET LEFT TNTO MARK STREET INTO JACOB SADIE STREET TILL TAXI RANK AT VREDENBURG AND RETURN ALONG THE SAME ROUTE. NOORDHOEK - LAAIPLEK _____ VANAF TAXI STAANPLEK LAAIPLEK LINKS IN ALMALAAN, LINKS IN MERINASTRAAT, REGS IN WATSONIASTRAAT LINKS ASTERSTRAAT, REGS IN HEIDE SINGEL, LINKS IN TULPSTRAAT, LINKS IN NEMESIASTRAAT, REGS IN ARISTEASTRAAT, LINKS IN ALMALAAN, REGS IN KERKSTRAAT, LINKS IN JAMESON STRAAT EN TERUG OOR DIESELFDE ROETE. NOORDHOEK - VELDDRIF _____ VANAF TAXI STAANPLEK LAAIPLEK NOORDHOEK, LINKS IN ALMALAAN, LINKS IN MERINASTRAAT REGS IN WATSONIASTRAAT, LINKS IN ASTERSTRAAT, REGS IN HEIDE SINGEL, LINKS IN TULPSTRAAT, LINKS IN NEMESIASTRAAT, REGS IN ARISTEASTRAAT, LINKS IN ALMALAAN, LIKS IN KERKSTRAAT, REGS IN HOOFWEG, LINKS IN JAMESONSTRAAT EN TERUG OOR DIESELFDE ROETE. OP.8248368. (2) ATLANTIC SHUTTLE SERVICES CC ID NO 199505448623. (3) DISTRICT: CAPE TOWN. POSTAL ADDRESS: UNIT D2 LUXMI WAY, ATHLONE, INDUSTRIA, 0000. (4) NEW APPLICATION. (5) 1 X 53 PASSENGERS. (6) THE CONVEYANCE OF PERSONS ON A PARTICULAR BUS ROUTE. (7) AUTHORITY: CHARTER SERVICE _____ FROM PICK UP POINTS AT UNIT D2 LUXMI WAY TO POINTS WITHIN THE WESTERN CAPE TO PLACES WITHIN THE RSA AND RETURN. TOURIST SERVICE _____ FROM PICK UP POINTS AT UNIT D2 LUXMI WAY PICK UP POINTS WITHIN THE WESTERN CAPE TO PLACES WITHIN THE RSA AND RETURN. SCHEDULED BUS SERVICE _____ 1. CISKEI ROUTE _____ FROM STOCK ROAD BUS RANK PHILIPPI EAST VIA STOCK ROAD AND TURN LEFT INTO R300, TURN RIGHT INTO N1, PAARL, WORCESTER, LAINGSBURG, LEEU GAMKA,

BEAUFORT WEST, ABERDEEN, GRAAF REINET, PEARSTON, COOKHOUSE, SOMERSET WEST. BEDFORD, ADELAIDE, FORT BEAUFORT, ALICE, KING WILLIAMSTOWN, EAST LONDON AND RETURN. 2. QUEENSTOWN ROUTE ------FROM STOCK ROAD BUS RANK PHILIPPI EAST VIA STOCK ROAD AND TURN LEFT INTO R300, TURN RIGHT INTO N1, PAARL, WORCESTER, LAINGSBURG, BEAUFORT WEST, ABERDEEN, GRAAF REINET, CRADOCK, TARKASTAD, QUEENSTOWN, COFIMVABA, TSOMO, BUTTERWORTH, NGQAMAKWE, IDUTYWA AND RETURN. 3. MAIN ROUTE _____ FROM STOCK ROAD BUS RANK PHILIPPI EAST VIA STOCK ROAD AND TURN LEFT INTO R300, TURN RIGHT INTO N1, PAARL, WORCESTER, LAINGSBURG, LEEU GAMKA, ABERDEEN, GRAAF REINET, CRADOCK, TARKASTAD, QUEENSTOWN, COFIMVABA, ENGCOBO, UMTATA, LADY FRERE AND RETURN. TIMETABLE _____ FORWARD JOURNEY SUNDAY DEPART 11H00; MONDAY DEPART 19H00; TUESDAY DEPART - 19H00; WEDNESDAY DEPART 19H00; THURSDAY DEPART 19H00; FRIDAY DEPART 19H00; SATURDAY DEPART 19H00. SUNDAY ARRIVAL 06H00, ARRIVAL MONDAY 10H00; TUESDAY 10H00; WEDNESDAY 10H00; THURSDAY 10H00; FRIDAY 10H00; SATURDAY 10H00. RETURN JOURNEY SUNDAY DEPART 10H00; MONDAY DEPART 10H00; TUESDAY DEPART 10H00; WEDNESDAY DEPART 10H00; THURSDAY DEPART 10H00; FRIDAY DEPART 10H00; SATURDAY DEPART 10H00. SUNDAY ARRIVAL 06H00; MONDAY ARRIVAL 06H00; TUESDAY ARRIVAL 06H00; WEDNESDAY ARRIVAL 06H00; THURSDAY ARRIVAL 06H00; FRIDAY ARRIVAL 06H00; SATURDAY ARRIVAL 06H00. OP.8248369. (2) MTETO NOLUBABALO N ID NO 7906010614080. (3) DISTRICT: WYNBERG. POSTAL ADDRESS: ZONE 9 NO 72, LANGA, 7455. (4) NEW APPLICATION. (5) 1 X 16 PASSENGERS. (6) THE CONVEYANCE OF OTHER. (7) AUTHORITY: CHARTER SERVICE _____ FROM PICK UP POINTS SITUATED WITHIN A RADIUS OF 35KM FORM PLACE OF

BUSINESS

SITUATED AT NO12 MZAKA STREET KTC GUGULETU 7750 TO POINTS WITHIN THE RSA AND RETURN. OP.8248372. (2) BASIL DANIEL B ID NO 6007225030088. (3) DISTRICT: BELLVILLE. POSTAL ADDRESS: 30 CHESTNUT PLACE, CHESTNUT WAY, OLD BELHAR, 7490. (4) NEW APPLICATION. (5) 1 X 10 PASSENGERS. (6) THE CONVEYANCE OF OTHER. (7) AUTHORITY: SCHOLAR SERVICE _____ FROM PLACE OF BUSINESS AT 30 CHESTNUT PLACE, BELHAR TO THEIR PREMISES IN BELHAR TO THE RESPECTIVE SCHOOLS AT BELHAR PRIMARY SCHOOL, GARDENIA PRIMARY SCHOOL AND RETURN. TIMETABLE MORNING 06H00 - 08H00 AFTERNOON 12H30 - 15H30 OP.8248373. (2) QWAKA M. ID NO 7508315585088. (3) DISTRICT: WYNBERG. POSTAL ADDRESS: P.O. 503, ENGCOBO, EC, 5050. (4) NEW APPLICATION. (5) 1 X 14 PASSENGERS. (6) THE CONVEYANCE OF OTHER. (7) AUTHORITY: CHARTER SERVICE _____ FROM PICK UP POINTS WITHIN A RADIUS OF 40KM PLACE OF BUSINESS SITUATED AT B98A IVUZI STREET KHAYELITSHA TO POINTS WITHIN THE RSA AND RETURN. OP.8248374. (2) JOHANNES EDWINA CINDY EC ID NO 8408090114080. (3) DISTRICT: EERSTE RIVER. POSTAL ADDRESS: 28 BREESAND STREET, EERSTE RIVER, DEVON PARK, 7100. (4) NEW APPLICATION. (5) 1 X 15 PASSENGERS. (6) THE CONVEYANCE OF OTHER. (7) AUTHORITY: CHARTER SERVICE _ _ _ _ _ _ _ _ _ _ _ _ _ _ _ _ _ _ FROM PICK UP POINTS SITUATED WITHIN A RADIUS OF 35KM FROM LACE OF BUSINESS SITUATED AT NO28 BREE SAND STREET EERSTE RIVER DE VON PARK 7100 TO POINTS WITHIN THE RSA AND RETURN. OP.8248375. (2) FETILE NELL N ID NO 6003165736081. (3) DISTRICT: KUILSRIVIER. POSTAL ADDRESS: 40931 NDYONDYO STREET, MACASSAR, KHAYELITSHA, 7784. (4) NEW APPLICATION. (5) 1 X 23 PASSENGERS. (6) THE CONVEYANCE OF OTHER. (7) AUTHORITY: CHARTER SERVICE _____ FROM PICK UP POINTS WITHIN A RADIUS OF 35KM FROM PLACE OF BUSINESS SITUATED AT 11 DEBUSSEY STREET DELFT SOUTH, DELFT 7100 TO POINTS WITHIN THE RSA AND RETURN ALONG THE ROUTE. OP.8248376. (2) MARAMBENI LP JP ID NO 8103056200086. (3) DISTRICT: HERMANUS. POSTAL ADDRESS: 8424 KWASA-KWASA, ZWELIHLE, HERMANUS, 7200. (4) NEW APPLICATION. (5) 1 X 23 PASSENGERS. (6) THE CONVEYANCE OF OTHER. (7) AUTHORITY: CHARTER SERVICE _____ FROM PICK UP POINTS WITHIN A RADIUS OF 35KM FROM PLACE OF BUSINESS SITUATED AT 424 KWASA, KWASA ZWELIHLE TO POINTS WITHIN THE RSA AND RETURN.

OP.8248377. (2) DLONGWANA Z Z ID NO 6204106152087. (3) DISTRICT: WYNBERG. POSTAL ADDRESS: P O BOX 127, ENGCOBO, 5050. (4) NEW APPLICATION. (5) 1 X 14 PASSENGERS. (6) THE CONVEYANCE OF OTHER. (7) AUTHORITY: CHARTER SERVICE _____ FROM PICK UP POINTS WITHIN A RADIUS OF 40KM FROM PLACE OF BUSINESS WHICH IS SITUATED AT B98A SITE, KHAYELITSHA TO POINTS WITHIN THE RSA AND RETURN. OP.8248378. (2) MZOLA THEMBELANI T ID NO 8309215923084. (3) DISTRICT: WYNBERG. POSTAL ADDRESS: D14 MATHAZIMA STREET, NYANGA EAST, 7755. (4) NEW APPLICATION. (5) 1 X 14 PASSENGERS. (6) THE CONVEYANCE OF OTHER. (7) AUTHORITY: CHARTER SERVICE _____ FROM PICK UP POINTS WITHIN A RADIUS OF 40KM FROM OF BUSINESS WHICH IS SITUATED AT B98A SITE C KHAYELITSHA TO POINTS WITHIN THE RSA AND RETURN. OP.8248379. (2) BUSAKWE WILLIE POTSOYI WP ID NO 5706255735083. (3) DISTRICT: WYNBERG. POSTAL ADDRESS: 9 NDULAMTHI STR, KUYASA, KHAYELITSHA, 7784. (4) NEW APPLICATION. (5) 1 X 14 PASSENGERS. (6) THE CONVEYANCE OF OTHER. (7) AUTHORITY: CHARTER SERVICE _____ FROM PICK UP POINTS WITHIN A RADIUS OF 40KM FROM PLACE OF BUSINESS WHICH TS SITUATED AT 6967 LOWER CROSS RAOD PHILLIPI TO POINTS WITHIN THE RSA AND RETURN. OP.8248380. (2) MALCOLM JOHN FELGATE MJ ID NO 4610205145081. (3) DISTRICT: CAPE TOWN. POSTAL ADDRESS: 173 MILNER ROAD, CLAREMONT, 7708. (4) NEW APPLICATION. (5) 1 X 10 PASSENGERS. (6) THE CONVEYANCE OF TAXI PASSENGERS. (7) AUTHORITY: CHARTER SERVICE _____ FROM PLACE OF BUSINESS SITUATED AT 173 MILNER ROAD CLAREMONT TO POINTS WITHIN THE RSA AND RETURN. TOURIST SERVICE _____ PICK UP POINTS WITHIN A RADIUS OF 35KMS FROM PLACE OF BUSINESS SITUATED AT 173 MILNER ROAD CLAREMONT TO POINTS WITHIN THE RSA AND RETURN. OP.8248382. (2) NKQEZO N. ID NO 8210205812081. (3) DISTRICT: KUILSRIVIER. POSTAL ADDRESS: 932 BUTHELEZI STREET, TOKOZA, 1426. (4) NEW APPLICATION. (5) 1 X 15 PASSENGERS. (6) THE CONVEYANCE OF OTHER. (7) AUTHORITY: CHARTER SERVICE _____ PICK UP POINTS WITHIN A RADIUS OF 35KMS FROM PLACE OF BUSINESS SITUATED ΑТ 21 TULIP STREET DUNOON TO POINTS IN THE RSA AND RETURN. OP.8248383. (2) JOSEPH THEODORE SCHEREKA JT ID NO 7901015150081. (3) DISTRICT: KUILSRIVIER. POSTAL ADDRESS: 10 LILLE STREET, MDIBA VILLAGE, BLUEDOWNS, 7100. (4) NEW APPLICATION. (5) 1 X 15 PASSENGERS. (6) THE CONVEYANCE OF OTHER. (7) AUTHORITY: CHARTER SERVICE _____

PICK UP POINTS WITHIN A RADIUS OF 45KMS FROM PLACE OF BUSINESS SITUATED ΑТ 10 LILLE STREET MALIBU VILLAGE BLUE DOWNS TO POINTS WITHIN THE RSA AND RETURN. OP.8248384. (2) DOUTIE MOEGAMAT MUNSIEF MM ID NO 7104125585086. (3) DISTRICT: WYNBERG. POSTAL ADDRESS: 25 AYLESBURY CRESCENT, WOODALE, OTTERY, 7780. (4) NEW APPLICATION. (5) 1 X 116 PASSENGERS. (6) THE CONVEYANCE OF OTHER. (7) AUTHORITY: CHARTER SERVICE _____ FROM PICK POINTS SITUATED WITHIN A RADIUS OF 35KM FROM PLACE OF BUSINESS SITUATED AT NO 28 BELLMORE AVENUE PENLYN ESTATE TO POINTS WITHIN THE RSA AND RETURN. OP.8248385. (2) NAWAHL DOUTIE N ID NO 7111290203080. (3) DISTRICT: WYNBERG. POSTAL ADDRESS: 28 BELLMORE AVENUE, PENLYN ESTATE, 7780. (4) NEW APPLICATION. (5) 1 X 16 PASSENGERS. (6) THE CONVEYANCE OF TAXI PASSENGERS. (7) AUTHORITY: CHARTER SERVICE _____ FROM PICK UP POINTS SITUATED WITHIN A RADIUS OF 35KM FROM PLACE OF BUSINESS SIUTATED AT NO28 BELLMORE AVENUE PENLYN ESTATE TO POINTS WITHIN THE RSA AND RETURN. OP.8248386. (2) PAMBANI MHLANGABEZI M ID NO 7606305495084. (3) DISTRICT: WYNBERG. POSTAL ADDRESS: POSBUS 806, DAGAMASKOP, MOSSELBAY, 6501. (4) NEW APPLICATION. (5) 1 X 14 PASSENGERS. (6) THE CONVEYANCE OF OTHER. (7) AUTHORITY: CHARTER SERVICE _____ FROM PICK UP POINTS WITHIN A RADIUS OF 20KM FROM PLACE OF BUSINESS WHICH IS SITUATED AT 98A IVUZI STREET KHAYELITSHA TO POINTS WITHIN THE RSA AND RETURN. OP.8248388. (2) PIETER JACOBUS JANTJIES PJ ID NO 5308285154086. (3) DISTRICT: STRAND. POSTAL ADDRESS: 25 SHOWBOAT STRAAT, MACASSAR, 7130. (4) NEW APPLICATION. (5) 1 X 15 PASSENGERS. (6) THE CONVEYANCE OF TAXI PASSENGERS. (7) AUTHORITY: SCHOLAR SERVICE TRANSPORT LEARNERS FROM THEIR PLACE OF RESIDENCE SITUATED AT NEW MACASSAR, OLD MACASSAR VILLAGE AND DEEP FREEZE TO THE RESPECTIVE SCHOOLS, OAKLAHOME STREET PRIMARY SCHOOL AND RETURN. TIMETABLE _____ MORNING - 06H30AM TO 08H00AM AFTERNOON - 12H00PM TO 15H00PM OP.8248390. (2) QAKAMBA NE NE ID NO 7109180785083. (3) DISTRICT: WYNBERG. POSTAL ADDRESS: 55786 MVUNDLA STREET, KUYASA, KHAYELITYSHA, 7784. (4) NEW APPLICATION. (5) 1 X 15 PASSENGERS. (6) THE CONVEYANCE OF TAXI PASSENGERS. (7) AUTHORITY:

CHARTER SERVICE

_____ PICK UP POINTS WITHIN RADIUS OF 20KM FROM PLACE OF BUSINESS SITUATEED AT THE 55-786 MUMDLA STREET KUYASA KHAYELITSHA TO POINTS WITHIN THE RSA AND RETURN. OP.8248391. (2) DOUGLAS GOJO D ID NO 6409105815085. (3) DISTRICT: WYNBERG. POSTAL ADDRESS: 63624 SWELINDABA GOVA STREET, MAKAZA, KHAYELITSHA, 7784. (4) NEW APPLICATION. (5) 1 X 15 PASSENGERS. (6) THE CONVEYANCE OF OTHER. (7) AUTHORITY: CHARTER SERVICE -----FROM PICK UP POINTS SITUATED WITHIN A RADIUS OF 35KM FROM PLACE OF BUSINESS SITUATED AT NO 63624 SWELINDABA GOVA STREET MAKAZA KHAYELITSHA TO POINTS WITHIN THE RSA AND RETURN. OP.8248392. (2) DAWNICA ERNSTZEN D ID NO 6411150139080. (3) DISTRICT: KUILSRIVIER. POSTAL ADDRESS: 1 OORBIETJIE STREET, SONEIKE, KUILSRIVER, 7583. (4) NEW APPLICATION. (5) 1 X 7 PASSENGERS. (6) THE CONVEYANCE OF TAXI PASSENGERS. (7) AUTHORITY: SCHOLAR SERVICE _____ THE CONVEYANCE OF LEARNERS FROM THEIR RESIDENCES SITUATED IN KUILSRIVER ТО THEIR RESPECTIVE SCHOOLS NAMELY DE KUILSRIVER PRIMARY AND DE KUILEN PRE-PRIMARY. TIMETABLE _____ MORNING - 06H30AM - 08H00AM AFTERNOON - 12H30PM - 15H15PM OP.8248411. (2) SIKAHLA ANDILE A ID NO 6912275648087. (3) DISTRICT: GEORGE. POSTAL ADDRESS: HOUSE 7424, INKWALI STREET, THAMBO SQUARE, THEMBALETHU, 6529. (4) NEW APPLICATION. (5) 1 X 33 PASSENGERS. (6) THE CONVEYANCE OF OTHER. (7) AUTHORITY: CHARTER SERVICE _____ FROM PICK UP POINTS WITHIN A RADIUS OF 35KM FROM PLACE OF BUSINESS SITUATED AT ZONE 4 7424 THEMBALETHU, GEORGE TO POINTS WITHIN THE RSA AND RETURN. OP.8248413. (2) SIKAHLA ANDILE A ID NO 6912275648087. (3) DISTRICT: GEORGE. POSTAL ADDRESS: HOUSE 7424, INKWALI STREET, THAMBO SQUARE, THEMBALETHU, 6529. (4) NEW APPLICATION. (5) 1 X 22 PASSENGERS. (6) THE CONVEYANCE OF OTHER. (7) AUTHORITY: CHARTER SERVICE _____ FROM PICK UP POINTS WITHIN A RADIUS OF 35KM FROM PLACE OF BUSINESS SITUATED AT ZONE 4 7424 THEMBALETHU, GEORGE TO POINTS WITHIN THE RSA AND RETURN. OP.8248420. (2) BOOYSEN ADRI JACOBUS AJ ID NO 7505105193081. (3) DISTRICT: BELLVILLE. POSTAL ADDRESS: 146 PINEDENE STREET, RAVENSMEAD, 7493. (4) NEW APPLICATION. (5) 1 X 23 PASSENGERS. (6) THE CONVEYANCE OF OTHER. (7) AUTHORITY: CHARTER SERVICE _____ FROM PLACE OF BUSINESS SITUATED IN 146 PINEDENE STREET, RAVENSMEAD IN A

PICK UP RADIUS OF 75KM TO POINTS WITHIN THE REPUBLIC OF SOUTH AFRICAN AND RETURN. OP.8248421. (2) BOOYSEN ADRI JACOBUS AJ ID NO 7505105193081. (3) DISTRICT: BELLVILLE. POSTAL ADDRESS: 146 PINEDENE STREET, RAVENSMEAD, 7493. (4) NEW APPLICATION. (5) 1 X 14 PASSENGERS. (6) THE CONVEYANCE OF OTHER. (7) AUTHORITY: CHARTER SERVICE _____ FROM PLACE OF BUSINESS IN 146 PINEDENE STREET RAVENMEAD IN A PICK UP RADIUS OF 75KM TO POINTS WITHIN THE REPUBLIC OF SOUTH AFRICA AND RETURN. SCHOLARS _____ LEERLING VAN PRIMARY AND SECONDARY SCHOOLS FROM ADRESS TO DIFFRENT SCHOOLS. SAFFIER IN PAROW AND HOOFWEG IN WESBANK. MORNINGS 06H25 - 08H00 AFTERNOONS 13H00 - 18H00 OP.8248424. (2) RANELO WELCOME AYANDA WA ID NO 7707215509087. (3) DISTRICT: BELLVILLE. POSTAL ADDRESS: 35 SYCAMORE CRESCENT, HIGHBURY PARK, KUILSRIVER, 7580 C/O LUCAS SMILE 1297 NEW CROSSROADS, NYANGA, 7785. (4) ADDITIONAL AUTHORITY, PERMIT NO. 1789817/0 FROM RANELO WELCOME AYANDA WA (15 X PASSENGERS, DISTRICT: BELLVILLE). (5) 1 X 15 PASSENGERS. (6) THE CONVEYANCE OF TAXI PASSENGERS. (7) AUTHORITY: Permit No. 1789817/0 P56 BELLVILLE-VREDEKLOOF _____ FROM BELLVILLE PUBLIC TRANSPORT INTERCHANGE, BELLRAIL ROAD, LEFT MODDERDAM ROAD, RIGHT VOORTREKKER ROAD, LEFT INTO OLD PAARL, LEFT INTO BILL BEZUIDENHOUT, RIGHT INTO SUIKERBOSSIE ROAD, LEFT INTO OLD OAK, RIGHT INTO EVERSDAL/STELLENRYK, RIGHT INTO DE BRON, RIGHT INTO VREDEKLOOF, LEFT INTO BOULEVARD ROAD RIGHT INTO DE BRON ROAD AND RETURN ALONG THE SAME ROUTE. 175 BELLVILLE-EVERSDAL ------VANAF TAXI STAANPLEK TE BELLVILLE, IN CHARL MALANSTRAAT, REGS IN VOORTREKKERWEG, LINKS MET OU PAARLWEG, LINKS IN BILL BEZUIDENHOUT RYLAAN, REGS IN SUIKERBOSSIESTRAAT, LINKS IN OLD OAKWEG, REGS IN PANORAMAWEG, LINKS IN MOUNTAINVIEW, REGS IN EDELWEISSTRAAT, REGS IN KENDALWEG, REGS IN SONDAL OOR EVERSDALWEG IN MOPANIESTRAAT, LINKS IN BETHANIESTRAAT, REGS IN VYEBOOMSTRAAT EVERSDAL EN TERUG SOOS VOLG: REGS IN HEBRONSTRAAT, OOR EVERSDALWEG, IN CHANTELEUR OOR MOUNTAINVIEW IN PANORAMAWEG, OOR OLD OAKWEG, IN SONNEBLOMSTRAAT, LINKS IN BILL BEZUIDENHOUT RYLAAN, REGS IN OU PAARLWEG, REGS IN VOORTREKKERWEG, LINKS IN CHARL MALANSTRAAT NA STAANPLEK TE BELLVILLE SPOORWEGSTASIE. F77 BELLVILLE-MITCHELL'S PLAIN ------FROM TAXI RANK IN BELLVILLE, INTO CHARL MALAN STREET, RIGHT INTO VOORTREKKER ROAD, RIGHT INTO R300, ALONG R300, LEFT INTO AZ BERMAN ROAD, RIGHT INTO IMPERIAL ROAD, RIGHT INTO FIRST AVENUE TO MITCHELLS PLAIN TAXI RANK MITCHELLS PLAIN AND RETURN ALONG THE SAME ROUTE.

H56 BELLVILLE-HERMANUS

------VANAF HUURMOTORSTAANPLEK TE BELLVILLE, CHARL MALANSTRAAT REGS IN VOORTREKKERSTRAAT, REGS IN R300 LINKS N2, GAAN VOORT OP N2 NA SOMERSET WES, GRABOUW, BOTRIVIER LINKS IN HAWSTON, ZWELIHLE NA HERMANUS HUURMOTORSTAANPLEK EN TERUG. H57 BELLVILLE-WORCESTER _____ VANAF HUURMOTORSTAANPLEK TE BELLVILLE, LINKS IN CHARL MALANSTRAAT REGS IN VOORTREKKERSTRAAT, LINKS IN R300, KUILSRIVIER SNELWEG REGS N1 VERBY PAARL TOT BY EERSTE ROBOT BY WORCESTER WAAR REGS GEDRAAI WORD IN BRANDWAGHTWEG, LANGS RABIELAAN, LINKS IN TULBAGHSTRAAT TOT BY HUURMOTORSTAANPLEK TE HOEK VAN BARING & TULBAGHSTRATE TE WORCESTER EN TERUG. ABOVE ROUTE IS SUBJECT TO THE FOLLOWING CONDITIONS: _____ A.THAT NO PASSENGERS ARE PICKED UP AT ANY OTHER TAXI RANK. B.THE VEHICLE MUST BE REGISTERED IN THE NAME OF THE LICENCE HOLDER.C.THE HOLDER OF THIS LICENCE IS PROHIBITED FROM ENTERING INTO ANY AGREEMENT WHEREBY ANOTHER PARTY IS PERMITTED TO UNDERTAKE ROAD TRANSPORTATION FOR OWN GAIN UNDER AUTHORITY OF THIS LICENCE.D.THE COMPLETE ROUTE MUST BE TRAVERSED AND NOT ONLY A PORTION OF IT.E.THE AUTHORITY IS REVIEWABLE AT ANY TIME.F. OPERATOR TO ADHERE TO THE CODE OF CONDUCT PRESCRIBED BY THE PROVINCIAL REGISTRAR FOR MINIBUS TAXI OPERATORS.G. ROUTES THROUGH ALL TOWNS ARE SUBJECT TO ANY APPLICABLE MUNICIPAL BY-LAWS AND OTHER CONDITIONS.H. THIS OPERATING LICENCE IS ONLY VALID WHILST THE PASSENGERS ARE PROTECTED BY A VALID PASSENGER LIABILITY INSURANCE COVER. LOCAL AUTHORITY REQUIREMENTS: _____ THE AUTHORISED VEHICLE, WHILST IN A PUBLIC TRANSPORT FACILITY, INCLUDING Α HOLDING AREA THAT IS PROVIDED FOR IT BY THE CITY OF CAPE TOWN, IS OPERATED IN ACCORDANCE WITH ANY MANAGEMENT PROCEDURES, AND/OR REGULATIONS THAT THE CITY HAS PUT IN PLACE AT THAT FACILITY. THE LICENCE HOLDER REMAINING A REGISTERED MEMBER OF THE TAXI ASSOCIATION OF WHICH HE OR SHE WAS A MEMBER AT THE DATE OF THE APPLICATION FOR THIS LICENCE. IN THE EVENT OF THE APPLICANT LEAVING HIS/HER ASSOCIATION OF WHICH HE/SHE WAS A MEMBER AT THE TIME OF GRANTING OF THIS OPERATING LICENCE, THE APPLICANT SHALL FORFEIT HIS/HER OPERATING LICENCE. ADDITIONAL ROUTES _____ 1.BELLVILLE - DURBANVILLE -------FROM TAXI RANK AT BELLVILLE, LEFT INTO STATION ROAD, RIGHT INTO DURBAN ROAD WHICH BECOMES WILLIE VAN SCHOOR ROAD, LEFT INTO BILL BEZUIDENHOUT ROAD, RIGHT INTO TYGER VALLEY CENTRE, RIGHT INTO OLD OAK ROAD, LEFT INTO DURBANVILLE ROAD, RIGHT INTO WELLINGTON ROAD, LEFT INTO NEW STREET, RIGHT INTO DURBANVILLE TAXI RANK AND RETURN ALONG THE SAME ROUTE. 2.BELLVILLE - NYANGA _____ FROM TAXI RANK AT BELLVILLE, RIGHT INTO CHARL MALAN STREET, RIGHT INTO

BELRAIL ROAD, RIGHT INTO MODDERDAM ROAD, LEFT INTO BORCHARDS QUARRY ROAD,

RIGHT INTO NY 108, LEFT INTO OWEN ROAD, LEFT INTO MILLERS ROAD, RIGHT TNTO ZWELITSHA DRIVE, RIGHT INTO SITHANDATHU ROAD TO NYANGA TAXI RANK AND RETURN ALONG THE SAME ROUTE. 4.BELLVILLE - MOWBRAY _____ FROM THE TAXI RANK AT BELLVILLE, RIGHT INTO CHARL MALAN STREET, RIGHT INTO BELRAIL ROAD, RIGHT INTO MODDERDAM ROAD WHICH BECOMES DUINEFONTEIN ROAD, RIGHT INTO KLIPFONTEIN ROAD, ALONG KLIPFONTEIN ROAD WHICH BECOMES DURBAN ROAD TO TAXI RANK AT MOWBRAY RAILWAY STATION AND RETURN ALONG THE SAME ROUTE. 40.BELLVILLE - WALLACEDENE FROM TAXI RANK AT BELLVILLE RAILWAY STATION, RIGHT INTO CHARL MALAN STREET, RIGHT INTO VOORTREKKER ROAD, LEFT INTO OLD PAARL ROAD PAST BRACKENFELL, NORTHPINE, SCOTTSDENE TO WALLACEDENE TURN-OFF TO TAXI RANK WALLACEDENE AND RETURN ALONG THE SAME ROUTE. 175.BELLVILLE - EVERSDAL _____ FROM TAXI RANK IN BELLVILLE, INTO CHARL MALAN STREET, RIGHT INTO VOORTREKKER ROAD, LEFT WITH OLD PAARL ROAD, LEFT INTO BILL BEZUDENHOUT AVE. RIGHT INTO SUIKERBOSSIE STREET, LEFT INTO OLD OAK ROAD, RIGHT INTO PANORAMA ROAD, LEFT INTO MOUNTAINVIEW, RIGHT INTO EDELWEIS STREET, RIGHT INTO KENDAL ROAD, RIGHT INTO SONDAL CROSS EVERSDAL ROAD INTO MOPANIE STREET, LEFT INTO BETHANIE STREET, RIGHT INTO VYEBOOM STREET, EVERSDAL AND RETURN AS FOLLOW: RIGHT INTO HEBRON STREET CROSS EVERSDAL ROAD, INTO CHANTELEUR CROSS MOUNTANVIEW INTO PANORAM ROAD CROSS OLD PAARL ROAD, INTO SONNEBLOM STREET, LEFT INTO BILL BEZUIDENHOUT, RIGHT INTO OLD PAARL ROAD, RIGHT INTO VOORTREKKER ROAD, LEFT INTO CHARL MALAN STREET TO TAXI RANK IN BELLVILLE RAILWAY STATION. P54.BELLVILLE - CAPE GATE MALL -----FROM BELLVILLE PUBLIC TRANSPORT INTERCHANGE, RIGHT INTO CHARL MALAN LEFT VOORTREKKER RIGHT INTO DURBAN ROAD, RIGHT INTO N1, LEFT INTO OKAVANGO ROAD, RIGHT INTO CAPE GATE CENTRE AND RETURN ALONG THE SAME ROUTE. K57.BELLVILLE - LOWER CROSS ROADS -----FROM TAXI RANK AT BELLVILLE RIGHT INTO CHARL MALAN STREET RIGHT INTO BELRAIL ROAD RIGHT INTO MODDERDAM ROAD LEFT INTO BORCHARDS QUARRY ROAD RIGHT INTO NY108 LEFT INTO OWEN ROAD LEFT INTO M5 DRIVE PROCEED TO PHILLIPI NGULUBE ROAD LEFT SYMPHONY ROAD PROCEED RIGHT STOCK ROAD LEFT NGWEBEBA ROAD AND RETURN THE SAME ROUTE. K72.WYNBERG - CENTURY CITY _____ FROM TAXI RANK IN WYNBERG RAILWAY STATION WYNBERG, INTO CHURCH STREET,

INTO EGHAM ROAD, RIGHT INTO WETTON ROAD, RIGHT INTO ROSMEAD RIGHT AVENUE, LEFT INTO OTTERY ROAD, LEFT INTO THE M5, ALONG THE M5, RIGHT INTO THE N1. ALONG THE N1, LEFT INTO SABLE ROAD, LEFT INTO RATANGA ROAD, RIGHT INTO CENTURY CITY TTANSPORT INTERCHANGE AND RETURN ALONG THE SAME ROUTE. Q72.NYANGA - VIA LOWER CROSS ROADS - MITCHELLS PLAIN FROM NYANGA TAXI RANK TURN RIGHT INTO EMMS DRIVE TURN LEFT INTO LANSDOWNE ROAD TURN RIGHT INTO AZ BERMAN DRIVE TURN LEFT INTO SYMPHONY WAY TURN RIGHT INTO MONOLWANA DRIVE TURN LEFT INTO THEKWANA ROAD TURN RIGHT INTO NGQWANG ROAD TURN LEFT INTO AZ BERMAN DRIVE TURN RIGHT INTO 3RD AVENUE RIGHT INTO NORTHERN TERMINAL TAXI RANK AND RETURN BACK. N73.BELLVILLE - DU NOON _____ _____ FROM BELLVILLE TAXI RANK INTO CHARL MALAN LEFT INTO VOORTREKKER RIGHT INTO DURBAN ROAD INTO FRANS CONRADIE INTO MCINTYRE, INTO PLATTEKLOOF ROAD INTO POTSDAM INTO DU NOON TAXI RANK AND RETURN ALONG THE SAME ROUTE. G30.BELLVILLE - UMTATA _____ VANAF TAXI STAANPLEK TE BELLVILLE, IN CHARL MALANSTRAAT, REGS IN VOORTREKKERSTRAAT, LINKS IN R300, REGS IN N1, LANGS N1 TOT BY BEAUFORT-WES, REGS IN R61, LANGS R61 TOT BY ABERDEEN, LINKS IN R57 TOT BY GRAAFF-REINET, REGS IN R62, IN R61 TOT BY TAXI STAANPLEK TE UMTATA EN TERUG OOR DIESELFDE ROETE. R94.BELLVILLE - ROBERTSON -------FROM BELLVILLE STATION TRANSPORT INTERCHANGE OFF BELLRAIL ROAD, LEFT INTO BELLRAIL ROAD, RIGHT INTO CHARL MALAN STREET, LEFT INTO VOORTREKKER ROAD, RIGHT INTO DURBAN ROAD (NO PICK UP & DROP OFFS) RIGHT ONTO N1 OFF-RAMP ONTO THE N1 VIA HOOG STREET, LEFT INTO HOOG STREET VIA WORCESTER VIA R60 RIGHT INTO ROBERTSON TAXI RANK AND RETURN ALONG THE SAME ROUTE. K91.BELLVILLE - GEORGE _____ FROM BELLVILLE INTERCHANGE, RIGHT INTO VOORTREKKER ROAD, R300, N2, SOMERSET WEST, GRABOUW, CALEDON, HEIDELBERG, MOSSELBAY TO GEORGE TAXI RANK AND RETURN ALONG THE SAME ROUTE. K92.BELLVILLE - STELLENBOSCH -----FROM BELLVILLE INTERCHANGE LEFT INTO MODDERDAM ROAD, RIGHT INTO VOORTREKKER ROAD, THAT BECOMES STRAND STREET, LEFT INTO LABELLA ROAD, RIGHT INTO BOTTELARY ROAD, RIGHT INTO R304, JOINS BIRD ROAD, TO TAXI RANK AND RETURN ALONG THE SAME ROUTE. J23.BELLVILLE - EAST LONDON FROM BELLVILLE TAXI RANK INTO CHARL MALAN, RIGHT VOORTREKKER ROAD, RIGHT R300, LEFT N2, PROCEED ON N2 PAST SOMERST WEST, GRABOUW, CALEDON, RIVIERSONDEREND, RIVERSDAL, MOSSEL BAY, GEORGE, KNYSNA, PLETTENBERG BAY, HUMANSDORP, PORT ELIZABETH, GRAHAMSTOWN INTO R72, ALONG R72 TO TAXI RANK

ΙN

EAST LONDON AND RETURN ALONG THE SAME ROUTE. M42.BELLVILLE - EAST LONDON _____ FROM BELLVILLE VIA PAARL, WORCESTER, TOUWSRIVER, LAINGSBURG, LEEU GAMKA, BEAUFORT WEST, ABERDEEN, PEARSTON, SOMERSET EAST, COOKHOUSE, ADELAIDE, FORT BEAUFORT, ALICE, MIDDELDRIFT, KEISKAMMAHOEK, KING WILLIAM'S TOWN, BISHO ΤO EAST LONDON AND RETURN ALONG THE SAME ROUTE. OP.8248425. (2) COENRAAD ABDUL KADER AK ID NO 7008295078089. (3) DISTRICT: GANYESA. POSTAL ADDRESS: 14 HONITON RD, PLUMSTEAD, 7800. (4) NEW APPLICATION. (5) 1 X 13 PASSENGERS. (6) THE CONVEYANCE OF OTHER. (7) AUTHORITY: CHARTER SERVICE -----WITHIN A RADIUS OF 5KM FROM GOODWOOD TRAFFIC DEPARTMENT TO POINTS WITHIN Α 35KM RADIUS AND RETURN. OP.8248426. (2) RANELO WELCOME AYANDA WA ID NO 7707215509087. (3) DISTRICT: BELLVILLE. POSTAL ADDRESS: 35 SYCAMORE CRESCENT, HIGHBURY PARK, KUILSRIVER, 7580 C/O LUCAS SMILE 1297 NEW CROSSROADS, NYANGA, 7785. (4) ADDITIONAL AUTHORITY, PERMIT NO. 1743809/3 FROM RANELO WELCOME AYANDA WA (13 X PASSENGERS, DISTRICT: BELLVILLE). (5) 1 X 13 PASSENGERS. (6) THE CONVEYANCE OF TAXI PASSENGERS. (7) AUTHORITY: Permit No. 1743809/3 2 BELLVILLE - NYANGA _____ FROM TAXI RANK AT BELLVILLE, RIGHT INTO CHARL MALAN STREET, RIGHT INTO BELLRAIL ROAD, RIGHT INTO MODDERDAM ROAD, LEFT INTO BORCHARDS QUARRY ROAD, RIGHT INTO NY 108, LEFT INTO OWEN ROAD, LEFT INTO MILLERS ROAD, RIGHT INTO ZWELITSHA DRIVE, RIGHT INTO SITHANDATHU ROAD TO NYANGA TAXI RANK AND RETURN ALONG THE SAME ROUTE. G30 BELLVILLE - UMTATA _____ VANAF TAXI STAANPLEK TE BELLVILLE, IN CHARL MALAN STRAAT, REGS IN VOORTREKKERSTRAAT, LINKS IN R300, REGS IN N1, LANGS N1 TOT BY BEAUFORT WEST, REGS IN R61, LANGS R61 TOT BY ABERDEEN, LINKS IN R57 TOT BY GRAAF-REINET, REGS IN R62, IN R61 TOT BY TAXI STAANPLEK TE UMTATA EN TERUG OOR DIESELFDE ROETE. H56 BELLVILLE - HERMANUS _____ VANAF HUURMOTORSTAANPLEK TE BELLVILLE, CHARL MALANSTRAAT REGS IN VOORTREKKERSTRAAT, REGS IN R300 LINKS N2, GAAN VOORT OP N2 NA SOMERSET WEST, GRABOUW, BOTRIVIER LINKS IN HAWSTON, ZWELILHE NA HERMANUS HUURMOTORSTAANPLEK EN TERUG. H57 BELLVILLE - WORCESTER _____ VANAF HUURMOTORSTAANPLEK TE BELLVILLE, LINKS IN CHARL MALANSTRAAT REGS IN VOORTREKKERSTRAAT, LINKS IN R300, KUILSRIVIER SNELWEG REGS N1 VERBY PAARL TOT BY EERSTE ROBOT BY WORCESTER WAAR REGS GEDRAAI WORD IN BRANDWAGHTWEG, LANGS RABIELAAN, LINKS IN TULBAGHSTRAAT TOT BY HUURMOTORSTAANPLEK TE HOEK VAN BARING & TULBAGHSTRATE TE WORCESTER EN TERUG. ABOVE ROUTES ARE SUBJECT TO THE FOOLOWING CONDITIONS: _____

A.THAT NO PASSENGERS ARE PICKED UP AT ANY OTHER RANK. B. THE VEHICLE MUST BE REGISTERED IN THE NAME OF THE APPLICANT. C.THE HOLDER OF THIS LICENCE IS PROHIBITED FROM ENTERING INTO ANY AGREEMENT WHEREBY ANOTHER PARTY IS LICENCE TO UNDERTAKE ROAD TRANSPORTATION FOR OWN GAIN UNDER AUTHORITY OF THIS LICENCE. D. THE COMPLETE ROUTE MUST BE TRAVERSED AND NOT ONLY A PORTION OF IT. E. THE AUTHORITY IS REVIEWABLE AT ANY TIME. F.THE OPERATOR TO ADHERE TO THE CODE OF CONDUCT PRESCRIBE BY PROVINCIAL REGISTRAR FOR THE MINIBUS TAXI OPERATOR. SUBJECT TO THE FOLLOWING CITY'S CONDITIONS: _____ G. THE AUTHORISED VEHICLE WHILST IN A PUBLIC TRANSPORT FACILITY, INCLUDING Ά HOLDING AREA THAT IS PROVIDED FOR IT BY THE CITY OF CAPE TOWN, IS OPERATED IN ACCORDANCE WITH ANY MANAGEMENT PROCEDURES, AND/OR REGULATIONS THAT THE CITY HAS PUT IN PLACE AT THAT FACILITY. H. THE LICENCE HOLDER REMAINING A REGISTERED MEMBER OF THE TAXI ASSOCIATION OF WHICH HE OR SHE WAS A MEMBER AT THE DATE OF APPLICATION FOR THIS LICENCE.IN THE EVENT OF THE APPLICANT LEAVING HIS/HER TAXI ASSOCIATION OF WHICH HE/SHE WAS A MEMBER AT THE TIME OF GRANTING OF THIS OPERATING LICENCE THE APPLICANT SHALL FOREFEIT HIS/HER OPERATING LICENCE. ADDITIONAL ROUTES _____ 1.BELLVILLE - DURBANVILLE _____ FROM TAXI RANK AT BELLVILLE, LEFT INTO STATION ROAD, RIGHT INTO DURBAN ROAD WHICH BECOMES WILLIE VAN SCHOOR ROAD, LEFT INTO BILL BEZUIDENHOUT ROAD, RIGHT INTO TYGER VALLEY CENTRE, RIGHT INTO OLD OAK ROAD, LEFT INTO DURBANVILLE ROAD, RIGHT INTO WELLINGTON ROAD, LEFT INTO NEW STREET, RIGHT INTO DURBANVILLE TAXI RANK AND RETURN ALONG THE SAME ROUTE. 4.BELLVILLE - MOWBRAY _____ FROM THE TAXI RANK AT BELLVILLE, RIGHT INTO CHARL MALAN STREET, RIGHT INTO BELRAIL ROAD, RIGHT INTO MODDERDAM ROAD WHICH BECOMES DUINEFONTEIN ROAD, RIGHT INTO KLIPFONTEIN ROAD, ALONG KLIPFONTEIN ROAD WHICH BECOMES DURBAN ROAD TO TAXI RANK AT MOWBRAY RAILWAY STATION AND RETURN ALONG THE SAME ROUTE. 40.BELLVILLE - WALLACEDENE _____ FROM TAXI RANK AT BELLVILLE RAILWAY STATION, RIGHT INTO CHARL MALAN STREET, RIGHT INTO VOORTREKKER ROAD, LEFT INTO OLD PAARL ROAD PAST BRACKENFELL, NORTHPINE, SCOTTSDENE TO WALLACEDENE TURN-OFF TO TAXI RANK WALLACEDENE AND RETURN ALONG THE SAME ROUTE. 175.BELLVILLE - EVERSDAL VANAF TAXI STAANPLEK TE BELLVILLE, IN CHARL MALANSTRAAT, REGS IN VOORTREKKERWEG, LINKS MET OU PAARLWEG, LINKS IN BILL BEZUIDENHOUT RYLAAN, REGS IN SUIKERBOSSIESTRAAT, LINKS IN OLD OAKWEG, REGS IN PANORAMAWEG, LINKS IN MOUNTAINVIEW, REGS IN EDELWEISSTRAAT, REGS IN KENDALWEG, REGS IN SONDAL

OOR EVERSDALWEG IN MOPANIESTRAAT, LINKS IN BETHANIESTRAAT, REGS IN

VYEBOOMSTRAAT EVERSDAL EN TERUG SOOS VOLG: REGS IN HEBRONSTRAAT, OOR EVERSDALWEG, IN CHANTELEUR OOR MOUNTAINVIEW IN PANORAMAWEG, OOR OLD OAKWEG, IN SONNEBLOMSTRAAT, LINKS IN BILL BEZUIDENHOUT RYLAAN, REGS IN OU PAARLWEG, REGS IN VOORTREKKERWEG, LINKS IN CHARL MALANSTRAAT NA STAANPLEK TE BELLVILLE SPOORWEGSTASIE. 404.BELLVILLE - BLOEKOMBOS ------FROM BELLVILLE TAXI RANK BELLVILLE, INTO CHARL MALAN STREET, RIGHT INTO VOORTREKKER ROAD, LEFT INTO OLD PAARL ROAD, RIGHT INTO NORTHPINE DRIVE, INTO BUITENSINGEL, INTO PARK AVE, INTO BOESAK STREET, RIGHT INTO FIRST GATE TO WALLACEDENE, INTO SECOND GATE INTO BLOEKOMBOS AND RETURN ALONG THE SAME ROUTE. 405.BELLVILLE - BLOEKOMBOS _____ FROM BELLVILLE TAXI RANK BELLVILLE, INTO CHARL MALAN STREET, RIGHT INTO VOORTREKKER ROAD, LEFT INTO OLD PAARL ROAD, RIGHT INTO BOTFONTEIN ROAD, LEFT INTO BOESAK STREET, RIGHT INTO FIRST GATE AT WALLACEDENE, INTO SECOND GATE AT BLOEKOMBOS AND RETURN ALONG THE SAME ROUTE. 601.BELLVILLE - WELGEMOED -----FROM TAXI RANK AT BELLVILLE, INTO STATION ROAD, RIGHT INTO DURBAN ROAD, LEFT INTO A J WEST ROAD, LEFT INTO MARKET STREET, RIGHT INTO LANDROS STREET, LEFT INTO VOORTREKKER ROAD, RIGHT INTO LINCOLN AVE, LEFT INTO FRANS CONRADIE DRIVE, RIGHT INTO MIKE PIENAAR DRIVE, LEFT AT KARL BREMER TO DROP-OFF AND PICK-UP, LEFT INTO MIKE PIENAAR, INTO JIP DE JAGER DRIVE, RIGHT INTO VAN RIEBEECKHOF ROAD TO WELGEDACHT WELGEMOED TO DROP-OFF AND PICK-UP ONLY AND RETURN ALONG THE SAME ROUTE. 602.BELLVILLE - WELGEMOED _____ FROM TAXI RANK AT BELLVILLE, INTO STATION ROAD, RIGHT INTO DURBAN ROAD, LEFT INTO A J WEST ROAD, LEFT INTO MARKET STREET, RIGHT INTO LANDROS STREET, LEFT INTO VOORTREKKER ROAD, RIGHT INTO LINCOLN AVE, LEFT INTO HENDRIK VERVOED ROAD, RIGHT INTO JIP DE JAGER DRIVE, RIGHT INTO VAN RIEBEECKHOF ROAD TO WELGEDACHT WELGEMOED TO DROP-OFF AND PICK-UP ONLY AND RETURN ALONG THE SAME ROUTE. P54.BELLVILLE - CAPE GATE MALL _____ FROM BELLVILLE PUBLIC TRANSPORT INTERCHANGE, RIGHT INTO CHARL MALAN LEFT VOORTREKKER RIGHT INTO DURBAN ROAD, RIGHT INTO N1, LEFT INTO OKAVANGO ROAD, RIGHT INTO CAPE GATE CENTRE AND RETURN ALONG THE SAME ROUTE. P56.BELLVILLE - VREDEKLOOF ------FROM BELLVILLE PUBLIC TRANSPORT INTERCHANGE, BELLRAIL ROAD, LEFT MODDERDAM ROAD, RIGHT VOORTREKKER ROAD, LEFT INTO OLD PAARL, LEFT INTO BILL BEZUIDENHOUT, RIGHT INTO SUIKERBOSSIE ROAD, LEFT INTO OLD OAK, RIGHT INTO EVERSDAL/STELLENRYK, RIGHT INTO DE BRON, RIGHT INTO VREDEKLOOF, LEFT INTO BOULEVARD ROAD, RIGHT INTO DE BRON ROAD AND RETURN ALONG THE SAME ROUTE. F77.BELLVILLE - MITCHELLS PLAIN -------FROM TAXI RANK IN BELLVILLE, INTO CHARL MALAN STREET, RIGHT INTO

VOORTREKKER ROAD, RIGHT INTO R300, ALONG R300, LEFT INTO AZ BERMAN ROAD, RIGHT INTO IMPERIAL ROAD, RIGHT INTO FIRST AVENUE TO MITCHELLS PLAIN TAXI RANK MITCHELLS PLAIN AND RETURN ALONG THE SAME ROUTE. N73.BELLVILLE - DU NOON _____ FROM BELLVILLE TAXI RANK INTO CHARL MALAN LEFT INTO VOORTREKKER RIGHT TNTO DURBAN ROAD INTO FRANS CONRADIE INTO MCINTYRE, INTO PLATTEKLOOF ROAD INTO POTSDAM INTO DU NOON TAXI RANK AND RETURN ALONG THE SAME ROUTE. K91.BELLVILLE - GEORGE _____ FROM BELLVILLE INTERCHANGE, RIGHT INTO VOORTREKKER ROAD, R300, N2, SOMERSET WEST, GRABOUW, CALEDON, HEIDELBERG, MOSSELBAY TO GEORGE TAXI RANK AND RETURN ALONG THE SAME ROUTE. K92.BELLVILLE - STELLENBOSCH _____ FROM BELLVILLE INTERCHANGE LEFT INTO MODDERDAM ROAD, RIGHT INTO VOORTREKKER ROAD, THAT BECOMES STRAND STREET, LEFT INTO LABELLA ROAD, RIGHT INTO BOTTELARY ROAD, RIGHT INTO R304, JOINS BIRD ROAD, TO TAXI RANK AND RETURN ALONG THE SAME ROUTE. K57.BELLVILLE - LOWER CROSS ROADS _____ FROM TAXI RANK AT BELLVILLE RIGHT INTO CHARL MALAN STREET RIGHT INTO BELRAIL ROAD RIGHT INTO MODDERDAM ROAD LEFT INTO BORCHARDS QUARRY ROAD RIGHT INTO NY108 LEFT INTO OWEN ROAD LEFT INTO M5 DRIVE PROCEED TO PHILLIPI NGULUBE ROAD LEFT SYMPHONY ROAD PROCEED RIGHT STOCK ROAD LEFT NGWEBEBA ROAD AND RETURN THE SAME ROUTE. Q72.NYANGA - VIA LOWER CROSS ROADS - MITCHELLS PLAIN _____ FROM NYANGA TAXI RANK TURN RIGHT INTO EMMS DRIVE TURN LEFT INTO LANSDOWNE ROAD TURN RIGHT INTO AZ BERMAN DRIVE TURN LEFT INTO SYMPHONY WAY TURN RIGHT INTO MONOLWANA DRIVE TURN LEFT INTO THEKWANA ROAD TURN RIGHT INTO NGOWANG ROAD TURN LEFT INTO AZ BERMAN DRIVE TURN RIGHT INTO 3RD AVENUE RIGHT INTO NORTHERN TERMINAL TAXI RANK AND RETURN BACK. R94.BELLVILLE - ROBERTSON _____ FROM BELLVILLE STATION TRANSPORT INTERCHANGE OFF BELLRAIL ROAD, LEFT INTO BELLRAIL ROAD, RIGHT INTO CHARL MALAN STREET, LEFT INTO VOORTREKKER ROAD, RIGHT INTO DURBAN ROAD (NO PICK UP & DROP OFFS) RIGHT ONTO N1 OFF-RAMP ONTO THE N1 VIA HOOG STREET, LEFT INTO HOOG STREET VIA WORCESTER VIA R60 RIGHT INTO ROBERTSON TAXI RANK AND RETURN ALONG THE SAME ROUTE. J23.BELLVILLE - EAST LONDON _____ FROM BELLVILLE TAXI RANK INTO CHARL MALAN, RIGHT VOORTREKKER ROAD, RIGHT R300, LEFT N2, PROCEED ON N2 PAST SOMERST WEST, GRABOUW, CALEDON, RIVIERSONDEREND, RIVERSDAL, MOSSEL BAY, GEORGE, KNYSNA, PLETTENBERG BAY, HUMANSDORP, PORT ELIZABETH, GRAHAMSTOWN INTO R72, ALONG R72 TO TAXI RANK ΤN EAST LONDON AND RETURN ALONG THE SAME ROUTE. G30.BELLVILLE - UMTATA -----

VANAF TAXI STAANPLEK TE BELLVILLE, IN CHARL MALANSTRAAT, REGS IN

VOORTREKKERSTRAAT, LINKS IN R300, REGS IN N1, LANGS N1 TOT BY BEAUFORT-WES, REGS IN R61, LANGS R61 TOT BY ABERDEEN, LINKS IN R57 TOT BY GRAAFF-REINET, REGS IN R62, IN R61 TOT BY TAXI STAANPLEK TE UMTATA EN TERUG OOR DIESELFDE ROETE. M42.BELLVILLE - EAST LONDON ------FROM BELLVILLE VIA PAARL, WORCESTER, TOUWSRIVER, LAINGSBURG, LEEU GAMKA, BEAUFORT WEST, ABERDEEN, PEARSTON, SOMERSET EAST, COOKHOUSE, ADELAIDE, FORT BEAUFORT, ALICE, MIDDELDRIFT, KEISKAMMAHOEK, KING WILLIAM'S TOWN, BISHO ТΟ EAST LONDON AND RETURN ALONG THE SAME ROUTE. OP.8248428. (2) WINELANDS EXPERIENCE ID NO 200403828823. (3) DISTRICT: PAARL. POSTAL ADDRESS: PO BOX 337, FRANSCHOEK, 7690. (4) NEW APPLICATION. (5) 1 X 6 PASSENGERS. (6) THE CONVEYANCE OF OTHER. (7) AUTHORITY: CHARTER SERVICE _____ PICK UP RADIUS WITHIN THE WESTERN CAPE FROM PLACE OF BUSINESS TO 10 PLACE VENDOME FRANSCHOEK TO POINTS WIHTIN THE WESTERN CAPE AND RETURN. OP.8248429. (2) RANELO WELCOME AYANDA WA ID NO 7707215509087. (3) DISTRICT: BELLVILLE. POSTAL ADDRESS: 35 SYCAMORE CRESCENT, HIGHBURY PARK, KUILSRIVER, 7580 C/O LUCAS SMILE 1297 NEW CROSSROADS, NYANGA, 7785. (4) ADDITIONAL AUTHORITY, PERMIT NO. 1789804/0 FROM RANELO WELCOME AYANDA WA (15 X PASSENGERS, DISTRICT: BELLVILLE). (5) 1 X 15 PASSENGERS. (6) THE CONVEYANCE OF TAXI PASSENGERS. (7) AUTHORITY: Permit No. 1789804/0 2 BELLVILLE-NYANGA FROM TAXI RANK AT BELLVILLE, RIGHT INTO CHARL MALAN STREET, RIGHT INTO BELRAIL ROAD, RIGHT INTO MODDERDAM ROAD, LEFT INTO BORCHARDS QUARRY ROAD, RIGHT INTO NY 108, LEFT INTO OWEN ROAD, LEFT INTO MILLERS ROAD, RIGHT INTO ZWELITSHA DRIVE, RIGHT INTO SITHANDATHU ROAD TO NYANGA TAXI RANK AND RETURN ALONG THE SAME ROUTE. 4 BELLVILLE-MOWBRAY _____ FROM THE TAXI RANK AT BELLVILLE, RIGHT INTO CHARL MALAN STREET, RIGHT INTO BELRAIL ROAD, RIGHT INTO MODDERDAM ROAD WHICH BECOMES DUINEFONTEIN ROAD, RIGHT INTO KLIPFONTEIN ROAD, ALONG KLIPFONTEIN ROAD WHICH BECOMES DURBAN ROAD TO TAXI RANK AT MOWBRAY RAILWAY STATION AND RETURN ALONG THE SAME ROUTE. 175 BELLVILLE-EVERSDAL VANAF TAXI STAANPLEK TE BELLVILLE, IN CHARL MALANSTRAAT, REGS IN VOORTREKKERWEG, LINKS MET OU PAARLWEG, LINKS IN BILL BEZUIDENHOUT RYLAAN, REGS IN SUIKERBOSSIESTRAAT, LINKS IN OLD OAKWEG, REGS IN PANORAMAWEG, LINKS IN MOUNTAINVIEW, REGS IN EDELWEISSTRAAT, REGS IN KENDALWEG, REGS IN SONDAL OOR EVERSDALWEG IN MOPANIESTRAAT, LINKS IN BETHANIESTRAAT, REGS IN

VYEBOOMSTRAAT EVERSDAL EN TERUG SOOS VOLG: REGS IN HEBRONSTRAAT, OOR

EVERSDALWEG, IN CHANTELEUR OOR MOUNTAINVIEW IN PANORAMAWEG, OOR OLD OAKWEG, IN SONNEBLOMSTRAAT, LINKS IN BILL BEZUIDENHOUT RYLAAN, REGS IN OU PAARLWEG, REGS IN VOORTREKKERWEG, LINKS IN CHARL MALANSTRAAT NA STAANPLEK TE BELLVILLE SPOORWEGSTASIE. F77 BELLVILLE-MITCHELL'S PLAIN _____ FROM TAXI RANK IN BELLVILLE, INTO CHARL MALAN STREET, RIGHT INTO VOORTREKKER ROAD, RIGHT INTO R300, ALONG R300, LEFT INTO AZ BERMAN ROAD, RIGHT INTO IMPERIAL ROAD, RIGHT INTO FIRST AVENUE TO MITCHELLS PLAIN TAXI RANK MITCHELLS PLAIN AND RETURN ALONG THE SAME ROUTE. 1 BELLVILLE-DURBANVILLE ------FROM TAXI RANK AT BELLVILLE, LEFT INTO STATION ROAD, RIGHT INTO DURBAN ROAD WHICH BECOMES WILLIE VAN SCHOOR ROAD, LEFT INTO BILL BEZUIDENHOUT ROAD, RIGHT INTO TYGER VALLEY CENTRE, RIGHT INTO OLD OAK ROAD, LEFT INTO DURBANVILLE ROAD, RIGHT INTO WELLINGTON ROAD, LEFT INTO NEW STREET, RIGHT INTO DURBANVILLE TAXI RANK AND RETURN ALONG THE SAME ROUTE. P56 BELLVILLE-VREDEKLOOF _____ FROM BELLVILLE PUBLIC TRANSPORT INTERCHANGE, BELLRAIL ROAD, LEFT MODDERDAM ROAD, RIGHT VOORTREKKER ROAD, LEFT INTO OLD PAARL, LEFT INTO BILL BEZUIDENHOUT, RIGHT INTO SUIKERBOSSIE ROAD, LEFT INTO OLD OAK, RIGHT INTO EVERSDAL/STELLENRYK, RIGHT INTO DE BRON, RIGHT INTO VREDEKLOOF, LEFT INTO BOULEVARD ROAD RIGHT INTO DE BRON ROAD AND RETURN ALONG THE SAME ROUTE. 40 BELLVILLE-WALLACEDENE _____ FROM TAXI RANK AT BELLVILLE RAILWAY STATION, RIGHT INTO CHARL MALAN STREET, RIGHT INTO VOORTREKKER ROAD, LEFT INTO OLD PAARL ROAD PAST BRACKENFELL, NORTHPINE, SCOTTSDENE TO WALLACEDENE TURN-OFF TO TAXI RANK WALLACEDENE AND RETURN ALONG THE SAME ROUTE. ABOVE ROUTE IS SUBJECT TO THE FOLLOWING CONDITIONS:-_____ A.THAT NO PASSENGERS ARE PICKED UP AT ANY OTHER TAXI RANK. B.THE VEHICLE MUST BE REGISTERED IN THE NAME OF THE LICENCE HOLDER.C.THE HOLDER OF THIS LICENCE IS PROHIBITED FROM ENTERING INTO ANY AGREEMENT WHEREBY ANOTHER PARTY IS PERMITTED TO UNDERTAKE ROAD TRANSPORTATION FOR OWN GAIN UNDER AUTHORITY OF THIS LICENCE.D.THE COMPLETE ROUTE MUST BE TRAVERSED AND NOT ONLY A PORTION OF IT.E.THE AUTHORITY IS REVIEWABLE AT ANY TIME.F. OPERATOR TO ADHERE TO THE CODE OF CONDUCT PRESCRIBED BY THE PROVINCIAL REGISTRAR FOR MINIBUS TAXI OPERATORS.G. ROUTES THROUGH ALL TOWNS ARE SUBJECT TO ANY APPLICABLE MUNICIPAL BY-LAWS AND OTHER CONDITIONS. H. THIS OPERATING LICENCE IS ONLY VALID WHILST THE PASSENGERS ARE PROTECTED BY A VALID PASSENGER LIABILITY INSURANCE COVER. LOCAL AUTHORITY REQUIREMENTS:-_____ THE AUTHORISED VEHICLE, WHILST IN A PUBLIC TRANSPORT FACILITY, INCLUDING Α HOLDING AREA THAT IS PROVIDED FOR IT BY THE CITY OF CAPE TOWN, IS

OPERATED

IN ACCORDANCE WITH ANY MANAGEMENT PROCEDURES, AND/OR REGULATIONS THAT THE CITY HAS PUT IN PLACE AT THAT FACILITY. THE LICENCE HOLDER REMAINING A REGISTERED MEMBER OF THE TAXI ASSOCIATION OF WHICH HE OR SHE WAS A MEMBER AT THE DATE OF THE APPLICATION FOR THIS LICENCE. IN THE EVENT OF THE APPLICANT LEAVING HIS/HER ASSOCIATION OF WHICH HE/SHE WAS A MEMBER AT THE TIME OF GRANTING OF THIS OPERATING LICENCE, THE APPLICANT SHALL FORFEIT HIS/HER OPERATING LICENCE. ADDITIONAL ROUTES _____ 404.BELLVILLE - BLOEKOMBOS _____ FROM BELLVILLE TAXI RANK BELLVILLE, INTO CHARL MALAN STREET, RIGHT INTO VOORTREKKER ROAD, LEFT INTO OLD PAARL ROAD, RIGHT INTO NORTHPINE DRIVE, INTO BUITENSINGEL, INTO PARK AVE, INTO BOESAK STREET, RIGHT INTO FIRST GATE TO WALLACEDENE, INTO SECOND GATE INTO BLOEKOMBOS AND RETURN ALONG THE SAME ROUTE. 405.BELLVILLE - BLOEKOMBOS _____ FROM BELLVILLE TAXI RANK BELLVILLE, INTO CHARL MALAN STREET, RIGHT INTO VOORTREKKER ROAD, LEFT INTO OLD PAARL ROAD, RIGHT INTO BOTFONTEIN ROAD, LEFT INTO BOESAK STREET, RIGHT INTO FIRST GATE AT WALLACEDENE, INTO SECOND GATE AT BLOEKOMBOS AND RETURN ALONG THE SAME ROUTE. 601.BELLVILLE - WELGEMOED _____ FROM TAXI RANK AT BELLVILLE, INTO STATION ROAD, RIGHT INTO DURBAN ROAD, LEFT INTO A J WEST ROAD, LEFT INTO MARKET STREET, RIGHT INTO LANDROS STREET, LEFT INTO VOORTREKKER ROAD, RIGHT INTO LINCOLN AVE, LEFT INTO FRANS CONRADIE DRIVE, RIGHT INTO MIKE PIENAAR DRIVE, LEFT AT KARL BREMER TO DROP-OFF AND PICK-UP, LEFT INTO MIKE PIENAAR, INTO JIP DE JAGER DRIVE, RIGHT INTO VAN RIEBEECKHOF ROAD TO WELGEDACHT WELGEMOED TO DROP-OFF AND PICK-UP ONLY AND RETURN ALONG THE SAME ROUTE. 602.BELLVILLE - WELGEMOED _____ FROM TAXI RANK AT BELLVILLE, INTO STATION ROAD, RIGHT INTO DURBAN ROAD, LEFT INTO A J WEST ROAD, LEFT INTO MARKET STREET, RIGHT INTO LANDROS STREET, LEFT INTO VOORTREKKER ROAD, RIGHT INTO LINCOLN AVE, LEFT INTO HENDRIK VERVOED ROAD, RIGHT INTO JIP DE JAGER DRIVE, RIGHT INTO VAN RIEBEECKHOF ROAD TO WELGEDACHT WELGEMOED TO DROP-OFF AND PICK-UP ONLY AND RETURN ALONG THE SAME ROUTE. OP.8248432. (2) YABO GABY G ID NO 6607045599087. (3) DISTRICT: BELLVILLE. POSTAL ADDRESS: 22 5TH AVENUE, FISANTEKRAAL, DURBANVILLE, 7550 C/O LUCAS SMILE 1297 NEW CROSSROADS, NYANGA, 7785. (4) ADDITIONAL AUTHORITY, PERMIT NO. 1785030/2 FROM YABO GABY G (15 X PASSENGERS, DISTRICT: BELLVILLE). (5) 1 X 15 PASSENGERS. (6) THE CONVEYANCE OF TAXI PASSENGERS. (7) AUTHORITY: Permit No. 1785030/2 4 BELLVILLE - MOWBRAY _____ FROM THE TAXI RANK AT BELLVILLE, RIGHT INTO CHARL MALAN STREET, RIGHT TNTO BELRAIL ROAD, RIGHT INTO MODDERDAM ROAD WHICH BECOMES DUINEFONTEIN ROAD,

RIGHT INTO KLIPFONTEIN ROAD, ALONG KLIPFONTEIN ROAD WHICH BECOMES DURBAN ROAD TO TAXI RANK AT MOWBRAY RAILWAY STATION AND RETURN ALONG THE SAME ROUTE. 1 BELLVILLE - DURBANVILLE _____ FROM TAXI RANK AT BELLVILLE, LEFT INTO STATION ROAD, RIGHT INTO DURBAN road WHICH BECOMES WILLIE VAN SCHOOR ROAD, LEFT INTO BILL BEZUIDENHOUT ROAD, RIGHT INTO TYGER VALLEY CENTRE, RIGHT INTO OLD OAK ROAD, LEFT INTO DURBANVILLE ROAD, RIGHT INTO WELLINGTON ROAD, LEFT INTO NEW STREET, RIGHT INTO DURBANVILLE TAXI RANK AND RETURN ALONG THE SAME ROUTE. 40 BELLVILLE-WALLACEDENE _____ FROM TAXI RANK AT BELLVILLE RAILWAY STATION, RIGHT INTO CHARL MALAN STREET. RIGHT INTO VOORTREKKER ROAD, LEFT INTO OLD PAARL ROAD PAST BRACKENFELL, NORTHPINE, SCOTTSDENE TO WALLACEDENE TURN-OFF TO TAXI RANK WALLACEDENE AND RETURN ALONG THE SAME ROUTE. 175 BELLVILLE - EVERSDAL ------VANAF TAXI STAANPLEK TE BELLVILLE, IN CHARL MALANSTRAAT, REGS IN VOORTREKKERWEG, LINKS MET OU PAARLWEG, LINKS IN BILL BEZUIDENHOUT RYLAAN, REGS IN SUIKERBOSSIESTRAAT, LINKS IN OLD OAKWEG, REGS IN PANORAMAWEG, LINKS IN MOUNTAINVIEW, REGS IN EDELWEISSTRAAT, REGS IN KENDALWEG, REGS IN SONDAL OOR EVERSDALWEG IN MOPANIESTRAAT, LINKS IN BETHANIESTRAAT, REGS IN VYEBOOMSTRAAT EVERSDAL EN TERUG SOOS VOLG: REGS IN HEBRONSTRAAT, OOR EVERSDALWEG, IN CHANTELEUR OOR MOUNTAINVIEW IN PANORAMAWEG, OOR OLD OAKWEG, IN SONNEBLOMSTRAAT, LINKS IN BILL BEZUIDENHOUT RYLAAN, REGS IN OU PAARLWEG, REGS IN VOORTREKKERWEG, LINKS IN CHARL MALANSTRAAT NA STAANPLEK TE BELLVILLE SPOORWEGSTASIE. 405 BELLVILLE - BLOEKOMBOS _____ FROM BELLVILLE TAXI RANK BELLVILLE, INTO CHARL MALAN STREET, RIGHT INTO VOORTREKKER ROAD, LEFT INTO OLD PAARL ROAD, RIGHT INTO BOTFONTEIN ROAD, LEFT INTO BOESAK STREET, RIGHT INTO FIRST GATE AT WALLACEDENE, INTO SECOND GATE AT BLOEKOMBOS AND RETURN ALONG THE SAME ROUTE ADDITIONAL AUTHORITY ------H56 BELLVILLE - HERMANUS _____ FROM TAXI RANK AT BELLVILLE CHARL MALAN STREET RIGHT INTO VOORTREKKER STREET RIGHT INTO R300 LEFT INTO N2 ALONG N2 TO SOMERSET WEST, GRABOUW, BOTRIVER LEFT INTO HAWSTON, ZWELIHLENA HERMANUS TAXI RANK AND RETURN ALONG THE SAME ROUTE. H57 BELLVILLE - WORCESTER _____ FROM TAXI RANK AT BELLVILLE LEFT INTO CHARL MALAN STREET RIGHT INTO

VOORTREKKER STREET LEFT INTO R300 KUILSRIVER NATIONAL ROAD RIGHT N1 PASS PAARL TILL FIRST ROBOT TILL WORCESTER TURN RIGHT INTO BRANDWEG ROAD ALONG RABIE AVE LEFT INTO TULBACH STREET TILL TAXI RANK AT THE CORNER OF BARING AND TULBACH STREEET AT WORCESTER AND RETURN ALONG THE SAME ROUTE. F77 BELLVILLE - MITCHELLS PLAIN ------FROM TAXI RANK IN BELLVILLE, INTO CHARL MALAN STREET, RIGHT INTO VOORTREKKER ROAD, RIGHT INTO R300, ALONG R300, LEFT INTO AZ BERMAN ROAD, RIGHT INTO IMPERIAL ROAD, RIGHT INTO FIRST AVENUE TO MITCHELLS PLAIN TAXI RANK MITCHELLS PLAIN AND RETURN ALONG THE SAME ROUTE. K91 BELLVILLE - GEORGE ------FROM BELLVILLE INTERCHANGE, RIGHT INTO VOORTREKKER ROAD, R300, N2, SOMERSET WEST, GRABOUW, CALEDON, HEIDELBERG, MOSSELBAY TO GEORGE TAXI RANK AND RETURN ALONG THE SAME ROUTE. K92 BELLVILLE - STELLENBOSCH _____ FROM BELLVILLE INTERCHANGE LEFT INTO MODDERDAM ROAD, RIGHT INTO VOORTREKKER ROAD, THAT BECOMES STRAND STREET, LEFT INTO LABELLA ROAD, RIGHT INTO BOTTELARY ROAD, RIGHT INTO R304, JOINS BIRD ROAD, TO TAXI RANK AND RETURN ALONG THE SAME ROUTE. M42 BELLVILLE - EAST LONDON _____ FROM BELLVILLE VIA PAARL, WORCESTER, TOUWSRIVER, LAINGSBURG, LEEU GAMKA, BEAUFORT WEST, ABERDEEN, PEARSTON, SOMERSET EAST, COOKHOUSE, ADELAIDE, FORT BEAUFORT, ALICE, MIDDELDRIFT, KEISKAMMAHOEK, KING WILLIAM'S TOWN, BISHO ТΟ EAST LONDON AND RETURN ALONG THE SAME ROUTE. R94 BELLVILLE - ROBERTSON FROM BELLVILLE STATION TRANSPORT INTERCHANGE OFF BELLRAIL ROAD, LEFT INTO BELLRAIL ROAD, RIGHT INTO CHARL MALAN STREET, LEFT INTO VOORTREKKER ROAD, RIGHT INTO DURBAN ROAD (NO PICK UP & DROP OFFS) RIGHT ONTO N1 OFF-RAMP ONTO THE N1 VIA HOOG STREET, LEFT INTO HOOG STREET VIA WORCESTER VIA R60 RIGHT INTO ROBERTSON TAXI RANK AND RETURN ALONG THE SAME ROUTE. G30 BELLVILLE - UMTATA _____ VANAF TAXI STAANPLEK TE BELLVILLE, IN CHARL MALANSTRAAT, REGS IN VOORTREKKERSTRAAT, LINKS IN R300, REGS IN N1, LANGS N1 TOT BY BEAUFORT-WES, REGS IN R61, LANGS R61 TOT BY ABERDEEN, LINKS IN R57 TOT BY GRAAFF-REINET, REGS IN R62, IN R61 TOT BY TAXI STAANPLEK TE UMTATA EN TERUG OOR DIESELFDE ROETE. J23 BELLVILLE - EAST LONDON FROM BELLVILLE TAXI RANK INTO CHARL MALAN, RIGHT VOORTREKKER ROAD, RIGHT R300, LEFT N2, PROCEED ON N2 PAST SOMERSET WEST, GRABOUW, CALEDON, RIVIERSONDEREND, RIVERSDAL, MOSSEL BAY, GEORGE, KNYSNA, PLETTENBERG BAY, HUMANSDORP, PORT ELIZABETH, GRAHAMSTOWN INTO R72, ALONG R72 TO TAXI RANK ΙN EAST LONDON AND RETURN ALONG THE SAME ROUTE. N73 BELLVILLE - DU NOON _____ FROM BELLVILLE TAXI RANK INTO CHARL MALAN LEFT INTO VOORTREKKER RIGHT INTO

DURBAN ROAD INTO FRANS CONRADIE INTO MCINTYRE, INTO PLATTEKLOOF ROAD INTO

POTSDAM INTO DU NOON TAXI RANK AND RETURN ALONG THE SAME ROUTE. P73 BELLIVLLE - GUGULETU _____ FROM BELLVILLE INTERCHANGE, RIGHT BELLRAIL ROAD, MODDERDAM ROAD, LEFT BORCHARDS QUARRY RIGHT NY 5, NY 6, LEFT NY 108, LEFT NY 1 TO GUGULETHU TAXT RANK AND RETURN ALONG THE SAME ROUTE. 2 BELLVILLE - NYANGA _____ FROM TAXI RANK AT BELLVILLE, RIGHT INTO CHARL MALAN STREET, RIGHT INTO BELRAIL ROAD, RIGHT INTO MODDERDAM ROAD, LEFT INTO BORCHARDS QUARRY ROAD, RIGHT INTO NY 108, LEFT INTO OWEN ROAD, LEFT INTO MILLERS ROAD, RIGHT TNTO ZWELITSHA DRIVE, RIGHT INTO SITHANDATHU ROAD TO NYANGA TAXI RANK AND RETURN ALONG THE SAME ROUTE. K57 BELLVILLE - LOWER CROSS ROADS FROM TAXI RANK AT BELLVILLE RIGHT INTO CHARL MALAN STREET RIGHT INTO BELRAIL ROAD RIGHT INTO MODDERDAM ROAD LEFT INTO BORCHARDS QUARRY ROAD RIGHT INTO NY108 LEFT INTO OWEN ROAD LEFT INTO M5 DRIVE PROCEED TO PHILLIPI NGULUBE ROAD LEFT SYMPHONY ROAD PROCEED RIGHT STOCK ROAD LEFT NGWEBEBA ROAD AND RETURN THE SAME ROUTE. P72 BELLVILLE - SOMARA _____ FROM BELLVILLE INTERCHANGE RIGHT INTO BELLRAIL ROAD, MODDERDAM ROAD, LEFT INTO BORCHARDS QUARRY, RIGHT MILLER N5, RIGHT NY 6, LEFT NY 108, LEFT NY 1, RIGHT LANSDOWNE LEFT IN DUINEFONTEIN EXT, LEFT INTO VANGUARD DRIVE, LEFT INTO OLIVER TAMBO DRIVE TO RANK AND RETURN ALONG THE SAME ROUTE. 601 BELLVILLE - WELGEMOED _____ FROM TAXI RANK AT BELLVILLE, INTO STATION ROAD, RIGHT INTO DURBAN ROAD, LEFT INTO AJ WEST ROAD, LEFT INTO MARKET STREET, RIGHT INTO LANDROS STREET, LEFT INTO VOORTREKKER ROAD, RIGHT INTO LINCOLN AVE, LEFT INTO FRANS CONRADIE DRIVE, RIGHT INTO MIKE PIENAAR DRIVE, LEFT AT KARL BREMER TO DROP-OFF AND PICK-UP, LEFT INTO MIKE PIENAAR, INTO JIP DE JAGER DRIVE, RIGHT INTO VAN RIEBEECKHOF ROAD TO WELGEDACHT, WELGEMOED TO DROP-OFF AND PICK-UP ONLY AND RETURN ALONG THE SAME ROUTE. 602 BELLVILLE - WELGEMOED _____ FROM TAXI RANK AT BELLVILLE, INTO STATION ROAD, RIGHT INTO DURBAN ROAD, LEFT INTO AJ WEST ROAD, LEFT INTO MARKET STREET, RIGHT INTO LANDROS STREET, LEFT INTO VOORTREKKER ROAD, RIGHT INTO LINCOLN AVE, LEFT INTO HENDRIK VERVOED ROAD, RIGHT INTO JIP DE JAGER DRIVE, RIGHT INTO VAN RIEBEECKHOF ROAD TO WELGEDACHT, WELGEMOED TO DROP-OFF AND PICK-UP ONLY AND RETURN ALONG THE SAME ROUTE. BELLVILLE - SPRINGBOK _____ FROM BELLVILLE FISANTEKRAAL, KLIPHEUWEL, MALMESBURY, MOREESBURG, CITRUSDAL, VREDENDAL, UPINGTON INTO SPRINGBOK AND RETURN ALONG THE SAME ROUTE. BELLVILLE - CERES

_____ FROM TAXI RANK JOIN BELLRAIL ROAD, RIGHT CHARL MALAN ROAD, LEFT VOORTREKKER ROAD, RIGHT DURBAN ROAD, RIGHT TO N1 TO WELLINGTON TO CERES AND RETURN THE SAME ROUTE. BELLVILLE - TSOLO _____ FROM BELLVILLE, N1, PAARL, WORCESTER, LAINGSBURG, BEAUFORT WEST, GRAAF REINET, MIDDELBURG, STEYNSBURG, MOLTENO, INDWE, ELLIOT, MACLEAR INTO TSOLO AND RETURN ALONG THE SAME ROUTE. OP.8248434. (2) MAGWAZA MICHAEL THANDUYISE MT ID NO 5906175869083. (3) DISTRICT: BELLVILLE. POSTAL ADDRESS: 251 SIKILELA STREET, KALKFONTEIN, KALKFONTEIN, 7380. (4) NEW APPLICATION. (5) 1 X 22 PASSENGERS. (6) THE CONVEYANCE OF OTHER. (7) AUTHORITY: CHARTER SERVICE FROM PLACE OF BUSINESS WITHIN RADIUS OF 35KM IN THE RSA AND RETURN. OP.8248435. (2) NDZUZO NOMBUYISELO ELDINA NE NE ID NO 6407170822085. (3) DISTRICT: CAPE TOWN. POSTAL ADDRESS: 28994 CURRY STREET, DUNON, MILNERTON, 7441. (4) NEW APPLICATION. (5) 1 X 22 PASSENGERS. (6) THE CONVEYANCE OF OTHER. (7) AUTHORITY: CHARTER SERVICE _____ FROM PICK UP POINTS WITHIN A RADIUS OF 25 KILOMETERS FROM PLACE OF BUISNESS SITUATED AT NO 50 CURRY STREET DU NOON MILNERTON TO POINTS WITHIN THE RSA AND RETURN. OP.8248436. (2) HYLTON ROSS TOURS PTY LTD ID NO 200000768607. (3) DISTRICT: REPUBLIC OF SA. POSTAL ADDRESS: P.O. BOX 287, PAARDEN EILAND, 7420. (4) NEW APPLICATION. (5) 1 X 49 PASSENGERS. (6) THE CONVEYANCE OF OTHER. (7) AUTHORITY: CHARTER SERVICE _____ PICK AND DROP OFF AT POINTS WITHIN THE RSA. OP.8248437. (2) HYLTON ROSS TOURS PTY LTD ID NO 200000768607. (3) DISTRICT: REPUBLIC OF SA. POSTAL ADDRESS: P.O. BOX 287, PAARDEN EILAND, 7420. (4) NEW APPLICATION. (5) 1 X 53 PASSENGERS. (6) THE CONVEYANCE OF OTHER. (7) AUTHORITY: CHARTER SERVICE _____ PICK UP AND DROP OFF AT POINTS WITHIN THE RSA. OP.8248438. (2) JONKERS SIMON CLIVE SC ID NO 7207055020089. (3) DISTRICT: MALMESBURY. POSTAL ADDRESS: WIELE WAAL STRAAT 30, ROBINVALE, ATLANTIS, 7349. (4) NEW APPLICATION. (5) 1 X 22 PASSENGERS. (6) THE CONVEYANCE OF OTHER. (7) AUTHORITY: STAFF SERVICE _____ 1. CONVEYANCE OF STAFF IN THE EMPLOYMENT OF SWATERLAND EXPLORT DIVISON FROM ATLANTIS VIA 1ST ROAD RIGHT IN GERWYN OWEN STREET, RIGHT AT 4 WAY STOP IN JOHN VAN NIEKERK STREET, LEFT AT 4 WAY STOP IN CAREL UYS DRIVE, RIGHT IN

NEIL HARE ROAD, LEFT IN BLOEMBOS ROAD, RIGHT IN OLD DASSENBERG ROAD, LEFT IN PHILADELPHIA STREET, RIGHT IN N7, LEFT IN VOORTREEKER ROAD TO 14TH AVENUE MAITLAND COL TIMBERS AND RETURN. CONVEYANCE OF STAFF IN THE EMPLOYMENT OF SWARTLAND EXPORT DIVISION FROM ATLANTIS VIA 1ST ROAD RIGHT IN GEWYN OWEN STREET, RIGHT 4 WAY STOP IN JOHAN VAN NIEKERK STREET, LEFT AT 4 WAY STOP IN CHAREL UYS DRIVE, RIGHT IN NEIL HARE ROAD LEFT IN BLOEMBOS ROAD, LEFT IN OLD DASSENBERG ROAD, RIGHT IN R304, LEFT IN N7, RIGHT AT T-JUNCTION IN MAIN ROAD MOOREESBURG TO SWARTLAND GROUP, KOTZE STREET, MOOREESBURG AND RETURN. FROM SWARTLAND IN CHARL UYS TO OU MAMRE DARLING ROAD, RIGHT INTO HOOFWEG DARLING OVER TRAIN LINE IN AREA OF DARLING, LEFT INTO DURBAN ROAD DARLING AND RETURN VIA SAME ROUTE. OP.8248439. (2) MOTOBELE MANRAILE M ID NO 6812061076081. (3) DISTRICT: WYNBERG. POSTAL ADDRESS: AA2 TOWN TWO, KHAYELITSHA, KHAYELITSHA, 7784. (4) NEW APPLICATION. (5) 1 X 14 PASSENGERS. (6) THE CONVEYANCE OF TAXI PASSENGERS. (7) AUTHORITY: CHARTER SERVICE _____ FROM PICK UP POINTS WITHIN A RADIUS OF 35 KM FROM PLACE OF BUSINESS SITUATED AT NO15463 NONJONGO STREET KHAYELITSHA TO POINTS WITHIN THE RSA AND RETURN. OP.8248440. (2) MOTOBELE MANRAILE M ID NO 6812061076081. (3) DISTRICT: WYNBERG. POSTAL ADDRESS: AA2 TOWN TWO, KHAYELITSHA, KHAYELITSHA, 7784. (4) NEW APPLICATION. (5) 1 X 14 PASSENGERS. (6) THE CONVEYANCE OF TAXI PASSENGERS. (7) AUTHORITY: CHARTER SERVICE _____ FROM PICK UP POINTS WITHIN A RADIUS OF 35 KM FROM PLACE OF BUSINESS SITUATED AT NO 15463 NONJONGO STREET KHAYELITSHA TO POINTS WITH THE RSA AND RETURN. OP.8248441. (2) DAVIDS ABRAHAM JOHANNES AJ ID NO 5312195143080. (3) DISTRICT: MALMESBURY. POSTAL ADDRESS: 18 ALBERTO STRAAT, AVONDALE, ATLANTIS, 7349. (4) NEW APPLICATION. (5) 1 X 22 PASSENGERS. (6) THE CONVEYANCE OF OTHER. (7) AUTHORITY: STAFF SERVICES _____ TRANSPORT STAFF OF ATLANTIS FOUNDARIES FROM RESIDENCES TO PLACE WORK IN ATLANTIS. OP.8248443. (2) PHILLIPS NICOLAAS JUPETER NJ ID NO 5008175070083. (3) DISTRICT: WYNBERG. POSTAL ADDRESS: P.O. BOX 2457, CAPE TOWN, 8000. (4) NEW APPLICATION. (5) 1 X 4 PASSENGERS. (6) THE CONVEYANCE OF TAXI PASSENGERS. (7) AUTHORITY: METERED TAXI SERVICE _____ PICK UP POINTS WITHIN A RADIUS OF 15 KM FROM PLACE OF BUSINESS SITUATED ΑT 93 CYPRUS WAY, WESTRIDGE MITCHELLS PLAIN TO POINTS WITHIN A RADIUS OF 35 KΜ AND RETURN. TARIFF _____

START (FLAG FALL) R2,00 FOR EACH KILOMETERR10,00 WAITING TIME: FOR EVERY HOUR WAITING TIME R48,00 (ONLY BE TO CHARGED WHEN THE HIRER REQUEST THE TAXI TO WAIT) LUGGAGE: FOR THE FIRST 25 KILOGRAMS NO CHARGE OP.8248448. (2) PARSON DANIEL JACOB DJ ID NO 4803215110084. (3) DISTRICT: KUILSRIVIER. POSTAL ADDRESS: 08 PHILLIP CRESCENT, EXT 14, BELHAR, 7490. (4) NEW APPLICATION. (5) 1 X 14 PASSENGERS. (6) THE CONVEYANCE OF TAXI PASSENGERS. (7) AUTHORITY: 133 EINDHOVEN DELFT - BELLVILLE _____ FROM TAXI RANK AT EINDHOVEN DELFT, ALONG DELFT MAIN ROAD, LEFT AT TRAFFIC SIGNAL, INTO STELLENBOSCH ARTERIAL ROAD, RIGHT AT ERICA DRIVE, LEFT INTO AKKERBOOM AVE, RIGHT IN AMANDEL ROAD, RIGHT INTO MODDERDAM ROAD, LEFT INTO BELRAIL ROAD TO BELLVILLE TAXI RANK AND RETURN ALONG THE SAME ROUTE. L18 LEIDEN/DELFT - BELLVILLE _____ FROM THE TAXI-RANK IN LEIDEN-C/O LEIDEN AVE & BARKA STREET VIA LEIDEN AVE, LEFT INTO DELFT MAIN ROAD, LEFT AT STELLENBOSCH ARTERIAL ROAD, RIGHT INTO SYMPHONY WAY, VIA MODDERDAM ROAD, LEFT AT BELRAIL ROAD, LEFT INTO TRAFFIC CIRCLE INTO TAXI INTERCHANGE BELLVILLE AND BACK VIA THE SAME ROUTE IN THE OPPOSITE DIRECTION. A97 DELFT SOUTH - BELLVILLE _____ FROM TAXI RANK AT MANGO STREET DELFT SOUTH INTO DELFT MAIN ROAD RIGHT TNTO VOORBRUG DRIVE RIGHT INTO DELFT MAIN ROAD LEFT INTO STELLENBOSCH ARTERIAL ROAD RIGHT INTO SYMPHONY ROAD INTO MODDERDAM ROAD LEFT INTO BELLRAIL ROAD LEFT INTO CHARL MALAN STREET TILL TAXI RANK AT BELLVILLE AND RETURN ALONG THE SAME ROUTE. 115 VOORBRUG DELFT - BELLVILLE _____ FROM TAXI RANK AT VOORBRUG DELFT ALONG MAIN ROAD DELFT, LEFT INTO STELLENBOSCH ARTERIAL, RIGHT INTO ERICA DRIVE, LEFT INTO AKKERBOOM AVE, RIGHT INTO AMANDEL AVE, RIGHT INTO MODDERDAM ROAD, LEFT INTO BELRAIL ROAD TO TAXI FACILITY AT BELLVILLE RAILWAY STATION BELLVILLE AND RETURN ALONG THE SAME ROUTE. 520 THE HAGUE DELFT - BELLVILLE ------FROM TAXI RANK AT THE HAGUE DELFT LEFT INTO DELFT MAIN ROAD LEFT INTO STELLENBOSCH ARTERIAL ROAD RIGHT INTO SYMPHONY ROAD CROSS ERICA AVE INTO MODDERDAM ROAD LEFT INTO BELLRAIL ROAD LEFT INTO CHARL MALAN STREET TILL BELLVILLE RAILWAY STATOP BELLVILLE AND RETURN ALONG THE SAME ROUTE. OP.8248463. (2) MATIA EDWIN MTSAMAI EM ID NO 6303295745089. (3) DISTRICT: BELLVILLE. POSTAL ADDRESS: 126 - 1ST AVENUE, KRAAIFONTEIN, 7570. (4) ADDITIONAL AUTHORITY, PERMIT NO. 1782840/1 FROM MATIA EDWIN MTSAMAI EM (13 X PASSENGERS, DISTRICT: BELLVILLE). (5) 1 X 13 PASSENGERS. (6) THE CONVEYANCE OF TAXI PASSENGERS. (7) AUTHORITY: Permit No. 1782840/1 1 BELLVILLE - DURBANVILLE FROM TAXI RANK AT BELLVILLE, LEFT INTO STATION ROAD, RIGHT INTO DURBAN

road

WHICH BECOMES WILLIE VAN SCHOOR ROAD, LEFT INTO BILL BEZUIDENHOUT ROAD, RIGHT INTO TYGER VALLEY CENTRE, RIGHT INTO OLD OAK ROAD, LEFT INTO DURBANVILLE ROAD, RIGHT INTO WELLINGTON ROAD, LEFT INTO NEW STREET, RIGHT INTO DURBANVILLE TAXI RANK AND RETURN ALONG THE SAME ROUTE. 601 BELLVILLE - WELGEMOED FROM TAXI RANK AT BELLVILLE, INTO STATION ROAD, RIGHT INTO DURBAN ROAD, LEFT INTO A J WEST ROAD, LEFT INTO MARKET STREET, RIGHT INTO LANDROS STREET, LEFT INTO VOORTREKKER ROAD, RIGHT INTO LINCOLN AVE, LEFT INTO FRANS CONRADIE DRIVE, RIGHT INTO MIKE PIENAAR DRIVE, LEFT AT KARL BREMER TO DROP-OFF AND PICK-UP, LEFT INTO MIKE PIENAAR, INTO JIP DE JAGER DRIVE, RIGHT INTO VAN RIEBEECKHOF ROAD TO WELGEDACHT WELGEMOED TO DROP-OFF AND PICK-UP ONLY AND RETURN ALONG THE SAME ROUTE. 602 BELLVILLE - WELGEMOED _____ FROM TAXI RANK AT BELLVILLE, INTO STATION ROAD, RIGHT INTO DURBAN ROAD, LEFT INTO A J WEST ROAD, LEFT INTO MARKET STREET, RIGHT INTO LANDROS STREET, LEFT INTO VOORTREKKER ROAD, RIGHT INTO LINCOLN AVE, LEFT INTO HENDRIK VERVOED ROAD, RIGHT INTO JIP DE JAGER DRIVE, RIGHT INTO VAN RIEBEECKHOF ROAD TO WELGEDACHT WELGEMOED TO DROP-OFF AND PICK-UP ONLY AND RETURN ALONG THE SAME ROUTE. H56 BELLVILLE - HERMANUS _____ VANAF HUURMOTORSTAANPLEK TE BELLVILLE, CHARL MALANSTRAAT REGS IN VOORTREKKERSTRAAT, REGS IN R300 LINKS N2, GAAN VOORT OP N2 NA SOMERSET WES, GRABOUW, BOTRIVIER LINKS IN HAWSTON, ZWELIHLE NA HERMANUS HUURMOTORSTAANPLEK EN TERUG OOR DIESELFDE ROETE. H57 BELLVILLE - WORCESTER _____ VANAF HUURMOTORSTAANPLEK TE BELLVILLE, LINKS IN CHARL MALANSTRAAT REGS IN VOORTREKKERSTRAAT, LINKS IN R300, KUILSRIVIER SNELWEG REGS N1 VERBY PAARL TOT BY EERSTE ROBOT BY WORCESTER WAAR REGS GEDRAAI WORD IN BRANDWAGHTWEG, LANGS RABIELAAN, LINKS IN TULBAGHSTRAAT TOT BY HUURMOTORSTAANPLEK TE HOEK VAN BARING & TULBAGHSTRATE TE WORCESTER EN TERUG OOR DIESELFDE ROETE. ADDITIONAL AUTHORITY _____ Q74 BELLVILLE - CERES _____ FROM BELLVILLE TAXI RANK CHARL MALAN ROAD, VOORTREKKER ROAD, R300, N1, KLAPMUTS ROAD TO WELLINGTON ROAD, R303 PAST HERMON, TULBAGH, WOLSELY TO CERES AND RETURN ALONG THE SAME ROUTE. DROP OFF ONLY. K91 BELLVILLE - GEORGE _____ FROM BELLVILLE INTERCHANGE, RIGHT INTO VOORTREKKER ROAD, R300, NN2, SOMERSET WEST, GRABOUW, CALEDON, HEIDELBERG, MOSSELBAY TO GEORGE TAXI RANK AND RETURN ALONG THE SAME ROUTE. OP.8248464. (2) MOSES ROSIE SUZETTA RS ID NO 6207200119084. (3) DISTRICT: BELLVILLE. POSTAL ADDRESS: 8 SPRUIT STREET, BOSONIA, KUILSRIVIER, 7570. (4) ADDITIONAL AUTHORITY, PERMIT NO. 507340/7 FROM MOSES ROSIE SUZETTA RS (13 X PASSENGERS, DISTRICT: BELLVILLE). (5) 1 X 13 PASSENGERS. (6) THE CONVEYANCE OF TAXI PASSENGERS. (7) AUTHORITY: Permit No. 507340/7

120 BELLVILLE - BELLVILLE SOUTH

FROM TAXI RANK IN SUID STREET BELLVILLE, RIGHT INTO CHARL MALAN STREET, RIGHT INTO BELLRAIL ROAD, RIGHT INTO MODDERDAM ROAD, LEFT INTO KASSELSVLEI, RIGHT INTO INDUSTRY STREET, RIGHT INTO OOP STREET, LEFT INTO OSBORNE STREET, LEFT INTO WERDA STREET, LEFT INTO INDUSTRY STREET, RIGHT INTO OOP STREET, LEFT FRANK LOUW AVENUE, BELLVILLE SOUTH AND RETURN ALONG THE SAME ROUTE. G34 BELLVILLE - WESBANK _____ VANAF TAXI STAANPLEK TE SUIDSTRAAT BELLVILLE, REGS IN CHARL MALANSTRAAT, IN BELLRAILWEG, LINKS IN STRANDSTRAAT, REGS IN R300, LINKS IN STELLENBOSCH ARTERIAL, REGS IN WESBANK HOOFSTRAAT, LANGS HOOFSTRAAT TOT BY TAXI STAANPLEK TE WESBANK OP VOORWAARDE DAT PASSASIERS SLEGS AFGELAAI WORD. ADDITIONAL AUTHORITY _____ BELLVILLE - BELLVILLE SOUTH _____ FROM TAXI RANK IN BELLVILLE INTO BELRAIL ROAD, RIGHT INTO MODDERDAM ROAD, LEFT INTO KASSELSVLEI ROAD AND RETURN, RIGHT OR LEFT INDUSTRY ROAD, RIGHT INTO OOP STREET, LEFT INTO OSBORNE AND WERDA AND RETURN, RIGHT INTO INSPAN ROAD, LEFT INTO DURHAM ROAD, LEFT INTO KASSELSVLEI TO STATION. FROM WERDA LEFT INTO INDUSTRY OR LEFT INTO ISCOR, RIGHT INTO OOP INTO BESTER ROAD TO GLENHAVEN LEFT INTO FRAUK LOWW AVENUE, LEFT OR RIGHT INTO KASSELSVLEI TO STATION, OR RETURN ALONG THE SAME ROUTE TO STATION. FROM WERDE RIGHT INTO ISCOR, RIGHT INTO SACKS CIRCLE AND RETURN, RIGHT OR LEFT ONTO ISCOR, LEFT INTO WERDE AND RETURN ALONG OSBORNE TO STATION. FROM SACKS CIRCLE RIGHT OR LEFT INTO PETER BARLOW TO STIKLAND STATION AND RETURN, RIGHT INTO BESTER ROAD, LEFT OR RIGHT INTO GLEUHAVEN ROAD OR CENTRAL DRIVE, RIGHT OR LEFT INTO OTTO MEYER AVENUE, RIGHT OR LEFT INTO GLEUHAVEN AVENUE, LEFT INTO ATHLONE STREET, RIGHT INTO KASSELSVLEI TO STATION OR REVERSE ROUTE THROUGH STIKLAND INDUSTRIAL AVCA, TURN AROUND BEFORE BRIDGE AND RETURN TO STATION. H69 BELLVILLE - GREENLANDS _____ FROM TAXI RANK IN BELLVILLE INTO BELRAIL ROAD, RIGHT INTO MODDERDAM ROAD, LEFT INTO YELLOW WOOD ROAD, THROUGH GREENLANDS, RETURN ALONG THE SAME ROUTE TO TAXI RANK IN BELLVILLE, LEFT AT YELLOW WOOD ROAD, RIGHT INTO MODDERDAM NORTH, LEFT INTO MODDERDAM EAST, RIGHT INTO SACKS CIRCLE INDUSTRIA AND RETURN TO TAXI RANK IN BELLVILLE. OP.8248465. (2) MOSES VICTOR VERNON VV ID NO 4808225621087. (3) DISTRICT: BELLVILLE. POSTAL ADDRESS: 105 OSBORNSTRAAT, BELLVILLE SUID, 7530. (4) ADDITIONAL AUTHORITY, PERMIT NO. 1754748/2 FROM MOSES VICTOR VERNON VV (14 X PASSENGERS, DISTRICT: BELLVILLE). (5) 1 X 14 PASSENGERS. (6) THE CONVEYANCE OF TAXI PASSENGERS. (7) AUTHORITY: Permit No. 1754748/2 120 BELLVILLE - BELLVILLE SOUTH ------FROM TAXI RANK IN SUID STREET BELLVILLE, RIGHT INTO CHARL MALAN STREET, RIGHT INTO BELLRAIL ROAD, RIGHT INTO MODDERDAM ROAD, LEFT INTO KASSELSVLEI, RIGHT INTO INDUSTRY STREET, RIGHT INTO OOP STREET, LEFT INTO OSBORNE STREET, LEFT INTO WERDA STREET, LEFT INTO INDUSTRY STREET, RIGHT INTO OOP

STREET, LEFT FRANK LOUW AVE, BELLVILLE SOUTH AND RETURN ALONG THE SAME ROUTE. G34 BELLVILLE - WESBANK _____ VANAF TAXI STAANPLEK TE SUIDSTRAAT BELLVILLE, REGS IN CHARL MALANSTRAAT ΤN BELLRAILWEG, LINKS IN STRANDSTRAAT REGS IN R300, LINKS IN STELLENBOSCH ARTERIAL, REGS IN WESBANK HOOFSTRAAT, LANGS HOOFSTRAAT TOT BY TAXI STAANPLEK TE WESBANK OP VOORWAARDE DAT PASSASIERS SLEG AFGELAAI WORD. ADDITIONAL AUTHORITY ------BELLVILLE - BELLVILLE SOUTH ------FROM TAXI RANK IN BELLVILLE INTO BELRAIL ROAD, RIGHT INTO MODDERDAM ROAD, LEFT INTO KASSELSVLEI ROAD AND RETURN, RIGHT OR LEFT INDUSTRY ROAD, RIGHT INTO OOP STREET, LEFT INTO OSBORNE AND WERDA AND RETURN, RIGHT INTO INSPAN ROAD, LEFT INTO DURHAM ROAD, LEFT INTO KASSELSVLEI TO STATION. FROM WERDA LEFT INTO INDUSTRY OR LEFT INTO ISCOR, RIGHT INTO OOP INTO BESTER ROAD TO GLENHAVEN LEFT INTO FRAUK LOWW AVENUE, LEFT OR RIGHT INTO KASSELSVLEI TO STATION, OR RETURN ALONG THE SAME ROUTE TO STATION. FROM WERDE RIGHT INTO ISCOR, RIGHT INTO SACKS CIRCLE AND RETURN, RIGHT OR LEFT ONTO ISCOR, LEFT INTO WERDE AND RETURN ALONG OSBORNE TO STATION. FROM SACKS CIRCLE RIGHT OR LEFT INTO PETER BARLOW TO STIKLAND STATION AND RETURN, RIGHT INTO BESTER ROAD, LEFT OR RIGHT INTO GLEUHAVEN ROAD OR CENTRAL DRIVE, RIGHT OR LEFT INTO OTTO MEYER AVENUE, RIGHT OR LEFT INTO GLEUHAVEN AVENUE, LEFT INTO ATHLONE STREET, RIGHT INTO KASSELSVLEI TO STATION OR REVERSE ROUTE THROUGH STIKLAND INDUSTRIAL AVCA, TURN AROUND BEFORE BRIDGE AND RETURN TO STATION. H69 BELLVILLE - GREENLANDS _____ FROM TAXI RANK IN BELLVILLE INTO BELRAIL ROAD, RIGHT INTO MODDERDAM ROAD, LEFT INTO YELLOW WOOD ROAD, THROUGH GREENLANDS, RETURN ALONG THE SAME ROUTE TO TAXI RANK IN BELLVILLE, LEFT AT YELLOW WOOD ROAD, RIGHT INTO MODDERDAM NORTH, LEFT INTO MODDERDAM EAST, RIGHT INTO SACKS CIRCLE INDUSTRIA AND RETURN TO TAXI RANK IN BELLVILLE. OP.8248467. (2) MOSES VICTOR VERNON VV ID NO 4808225621087. (3) DISTRICT: BELLVILLE. POSTAL ADDRESS: 105 OSBORNSTRAAT, BELLVILLE SUID, 7530. (4) ADDITIONAL AUTHORITY, PERMIT NO. 1518368/6 FROM MOSES VICTOR VERNON VV (13 X PASSENGERS, DISTRICT: BELLVILLE). (5) 1 X 13 PASSENGERS. (6) THE CONVEYANCE OF TAXI PASSENGERS. (7) AUTHORITY: Permit No. 1518368/6 120 BELLVILLE - BELLVILLE SOUTH _____ FROM TAXI RANK IN SUID STREET, BELLVILLE RIGHT INTO CHARL MALAN STREET, RIGHT INTO BELRAIL ROAD, RIGHT INTO MODDERDAM ROAD, LEFT INTO KASSELSVLEI, RIGHT INTO INDUSTRY STREET, RIGHT INTO OOP STREET, LEFT INTO OSBORNE STREET, LEFT INTO WERDA STREET, LEFT INTO INDUSTRY STREET, RIGHT INTO OOP STREET, LEFT INTO FRANK LOUW AVENUE, BELLVILLE SOUTH AND RETURN ALONG THE SAME ROUTE. G34 BELLVILLE - WESBANK _____

VANAF TAXI STAANPLEK TE SUIDSTRAAT BELLVILLE, REGS IN CHARL MALANSTRAAT, IN BELLRAILWEG, LINKS IN STRANDSTRAAT REGS IN R300, LINKS IN STELLENBOSCH ARTERIAL, REGS IN WESBANK HOOFSTRAAT, LANGS HOOFSTRAAT TOT BY TAXI STAANPLEK TE WESBANK OP VOORWAARDE DAT PASSASIERS SLEGS AFGELAAI WORD. ADDITIONAL AUTHORITY ------BELLVILLE - BELLVILLE SOUTH _____ FROM TAXI RANK IN BELLVILLE INTO BELRAIL ROAD, RIGHT INTO MODDERDAM ROAD, LEFT INTO KASSELSVLEI ROAD AND RETURN, RIGHT OR LEFT INDUSTRY ROAD, RIGHT INTO OOP STREET, LEFT INTO OSBORNE AND WERDA AND RETURN, RIGHT INTO INSPAN ROAD, LEFT INTO DURHAM ROAD, LEFT INTO KASSELSVLEI TO STATION. FROM WERDA LEFT INTO INDUSTRY OR LEFT INTO ISCOR, RIGHT INTO OOP INTO BESTER ROAD TO GLENHAVEN LEFT INTO FRAUK LOWW AVENUE, LEFT OR RIGHT INTO KASSELSVLEI TO STATION, OR RETURN ALONG THE SAME ROUTE TO STATION. FROM WERDE RIGHT INTO ISCOR, RIGHT INTO SACKS CIRCLE AND RETURN, RIGHT OR LEFT ONTO ISCOR, LEFT INTO WERDE AND RETURN ALONG OSBORNE TO STATION. FROM SACKS CIRCLE RIGHT OR LEFT INTO PETER BARLOW TO STIKLAND STATION AND RETURN, RIGHT INTO BESTER ROAD, LEFT OR RIGHT INTO GLEUHAVEN ROAD OR CENTRAL DRIVE, RIGHT OR LEFT INTO OTTO MEYER AVENUE, RIGHT OR LEFT INTO GLEUHAVEN AVENUE, LEFT INTO ATHLONE STREET, RIGHT INTO KASSELSVLEI TO STATION OR REVERSE ROUTE THROUGH STIKLAND INDUSTRIAL AVCA, TURN AROUND BEFORE BRIDGE AND RETURN TO STATION. H69 BELLVILLE - GREENLANDS FROM TAXI RANK IN BELLVILLE INTO BELRAIL ROAD, RIGHT INTO MODDERDAM ROAD, LEFT INTO YELLOW WOOD ROAD, THROUGH GREENLANDS, RETURN ALONG THE SAME ROUTE TO TAXI RANK IN BELLVILLE, LEFT AT YELLOW WOOD ROAD, RIGHT INTO MODDERDAM NORTH, LEFT INTO MODDERDAM EAST, RIGHT INTO SACKS CIRCLE INDUSTRIA AND RETURN TO TAXI RANK IN BELLVILLE. OP.8248468. (2) DU PLOOY ABRAHAM A ID NO 3912015052080. (3) DISTRICT: BELLVILLE. POSTAL ADDRESS: 74 INDUSTRIE STRAAT, BELLVILLE SUID, 7533. (4) ADDITIONAL AUTHORITY, PERMIT NO. 501055/4 FROM DU PLOOY ABRAHAM A (9 X PASSENGERS, DISTRICT: BELLVILLE). (5) 1 X 9 PASSENGERS. (6) THE CONVEYANCE OF TAXI PASSENGERS. (7) AUTHORITY: Permit No. 501055/4 120 - BELLVILLE - BELLVILLE SOUTH FROM TAXI RANK IN SUID STREET BELLVILLE, RIGHT INTO CHARL MALAN STREET, RIGHT INTO BELLRAIL ROAD, RIGHT INTO MODDERDAM ROAD, LEFT INTO KASSELSVLEI, RIGHT INTO INDUSTRY STREET, RIGHT INTO OOP STREET, LEFT INTO OSBORNE STREET, LEFT INTO WERDA STREET, LEFT INTO INDUSTRY STREET, RIGHT INTO OOP STREET, LEFT FRANK LOUW AVE, BELLVILLE SOUTH AND RETURN ALONG THE SAME ROUTE. 121 - BELLVILLE - EERSTE RIVER FROM TAXI RANK IN SUID STREET BELLVILLE, RIGHT INTO CHARL MALAN STREET, RIGHT INTO BELLRAIL ROAD, LEFT INTO DE LA HAYE AVE, LEFT INTO STRAND ROAD WHICH BECOMES RIEBEECK ROAD, RIGHT INTO STATION STREET TO BLACKHEATH STATION, BACK INTO STRAND ROAD, RIGHT INTO BUTSKOP ROAD, LEFT INTO FREDRICK

STREET, RIGHT INTO ROGER STREET, LEFT INTO ALBERT PHILANDER STREET, LEFT INTO MELTON ROSE ROAD, RIGHT INTO HINDLE ROAD, LEFT INTO FOREST ROAD, RIGHT INTO STRAND ROAD, LEFT INTO EERSTE RIVER RAILWAY STATION AND RETURN ALONG THE SAME ROUTE. 122 BELLVILLE - TYGERBERG HOSPITAL FROM TAXI RANK IN SUID STREET BELLVILLE, RIGHT INTO DURBAN ROAD, LEFT A J WEST STREET, LEFT INTO MARK STREET, LEFT LANDROSS STREET, RIGHT INTO TIENIE MEYER AVE / MIKE PIENAAR BOULEVARD, LEFT INTO TYGERBERG HOSPITAL AND RETURN ALONG THE SAME ROUTE. 123 - BELLVILLE - KARL BREMER HOSPITAL FROM TAXI RANK AT SUID STREET BELLVILLE, RIGHT INTO DURBAN ROAD, LEFT INTO A J WEST STREET, LEFT INTO MARK STREET, RIGHT INTO LANDDROS STREET, LEFT INTO VOORTREKKER ROAD, RIGHT INTO MIKE PIENAAR BOULEVARD TO KARL BREMER HOSPITAL AND RETURN ALONG THE SAME ROUTE. ADDITIONAL AUTHORITY _____ BELLVILLE - BELLVILLE SOUTH ------FROM TAXI RANK IN BELLVILLE INTO BELRAIL ROAD, RIGHT INTO MODDERDAM ROAD, LEFT INTO KASSELSVLEI ROAD AND RETURN, RIGHT OR LEFT INDUSTRY ROAD, RIGHT INTO OOP STREET, LEFT INTO OSBORNE AND WERDA AND RETURN, RIGHT INTO INSPAN ROAD, LEFT INTO DURHAM ROAD, LEFT INTO KASSELSVLEI TO STATION. FROM WERDA LEFT INTO INDUSTRY OR LEFT INTO ISCOR, RIGHT INTO OOP INTO BESTER ROAD TO GLENHAVEN LEFT INTO FRAUK LOWW AVENUE, LEFT OR RIGHT INTO KASSELSVLEI TO STATION, OR RETURN ALONG THE SAME ROUTE TO STATION. FROM WERDE RIGHT INTO ISCOR, RIGHT INTO SACKS CIRCLE AND RETURN, RIGHT OR LEFT ONTO ISCOR, LEFT INTO WERDE AND RETURN ALONG OSBORNE TO STATION. FROM SACKS CIRCLE RIGHT OR LEFT INTO PETER BARLOW TO STIKLAND STATION AND RETURN, RIGHT INTO BESTER ROAD, LEFT OR RIGHT INTO GLEUHAVEN ROAD OR CENTRAL DRIVE, RIGHT OR LEFT INTO OTTO MEYER AVENUE, RIGHT OR LEFT INTO GLEUHAVEN AVENUE, LEFT INTO ATHLONE STREET, RIGHT INTO KASSELSVLEI TO STATION OR REVERSE ROUTE THROUGH STIKLAND INDUSTRIAL AVCA, TURN AROUND BEFORE BRIDGE AND RETURN TO STATION. H69 BELLVILLE - GREENLANDS FROM TAXI RANK IN BELLVILLE INTO BELRAIL ROAD, RIGHT INTO MODDERDAM ROAD, LEFT INTO YELLOW WOOD ROAD, THROUGH GREENLANDS, RETURN ALONG THE SAME ROUTE TO TAXI RANK IN BELLVILLE, LEFT AT YELLOW WOOD ROAD, RIGHT INTO MODDERDAM NORTH, LEFT INTO MODDERDAM EAST, RIGHT INTO SACKS CIRCLE INDUSTRIA AND RETURN TO TAXI RANK IN BELLVILLE. OP.8248470. (2) MKHONO PHATINTONGA P ID NO 6606235701081. (3) DISTRICT: CALITZDORP. POSTAL ADDRESS: 13278 PEDRO SINGEL, WALLACEDENE, 7570. (4) ADDITIONAL AUTHORITY, PERMIT NO. 1534741/5 FROM MKHONO PHATINTONGA P (13 X PASSENGERS, DISTRICT: CALITZDORP). (5) 1 X 13 PASSENGERS. (6) THE CONVEYANCE OF TAXI PASSENGERS. (7) AUTHORITY: Permit No. 1534741/5 120 - BELLVILLE - BELLVILLE SOUTH

FROM TAXI RANK IN BELLVILLE INTO BELRAIL ROAD, RIGHT INTO MODDERDAM ROAD, LEFT INTO KASSELSVLEI ROAD AND RETURN, RIGHT OR LEFT INDUSTRY ROAD, RIGHT INTO OOP STREET, LEFT INTO OSBORNE AND WERDA AND RETURN, RIGHT INTO INSPAN

ROAD, LEFT INTO DURHAM ROAD, LEFT INTO KASSELSVLEI TO STATION. FROM WERDA LEFT INTO INDUSTRY OR LEFT INTO ISCOR, RIGHT INTO OOP INTO BESTER ROAD TO GLENHAVEN LEFT INTO FRAUK LOWW AVENUE, LEFT OR RIGHT INTO KASSELSVLEI TO STATION, OR RETURN ALONG THE SAME ROUTE TO STATION. FROM WERDE RIGHT INTO ISCOR, RIGHT INTO SACKS CIRCLE AND RETURN, RIGHT OR LEFT ONTO ISCOR, LEFT INTO WERDE AND RETURN ALONG OSBORNE TO STATION. FROM SACKS CIRCLE RIGHT OR

LEFT INTO PETER BARLOW TO STIKLAND STATION AND RETURN, RIGHT INTO BESTER ROAD, LEFT OR RIGHT INTO GLEUHAVEN ROAD OR CENTRAL DRIVE, RIGHT OR LEFT INTO OTTO MEYER AVENUE, RIGHT OR LEFT INTO GLEUHAVEN AVENUE, LEFT INTO ATHLONE STREET, RIGHT INTO KASSELSVLEI TO STATION OR REVERSE ROUTE THROUGH

STIKLAND INDUSTRIAL AVCA, TURN AROUND BEFORE BRIDGE AND RETURN TO STATION.

H69 BELLVILLE - GREENLANDS

FROM TAXI RANK IN BELLVILLE INTO BELRAIL ROAD, RIGHT INTO MODDERDAM ROAD, LEFT INTO YELLOW WOOD ROAD, THROUGH GREENLANDS, RETURN ALONG THE SAME ROUTE

TO TAXI RANK IN BELLVILLE, LEFT AT YELLOW WOOD ROAD, RIGHT INTO MODDERDAM NORTH, LEFT INTO MODDERDAM EAST, RIGHT INTO SACKS CIRCLE INDUSTRIA AND RETURN TO TAXI RANK IN BELLVILLE.

OP.8248471. (2) MOSES ISAAC GEORGE ROBERT IGR ID NO 5710165181081. (3) DISTRICT: BELLVILLE. POSTAL ADDRESS: 8 SPRUIT STREET, BOSONIA, KUILSRIVER, 7570. (4) ADDITIONAL AUTHORITY, PERMIT NO. 1790017/1 FROM MOSES ISAAC GEORGE ROBERT IGR (12 X PASSENGERS, DISTRICT: BELLVILLE). (5) 1 X 12 PASSENGERS. (6) THE CONVEYANCE OF TAXI PASSENGERS. (7) AUTHORITY:

FROM TAXI RANK IN SUID STREET BELLVILLE, RIGHT INTO CHARL MALAN STREET, RIGHT INTO BELLRAIL ROAD, RIGHT INTO MODDERDAM ROAD, LEFT INTO KASSELSVLEI, RIGHT INTO INDUSTRY STREET, RIGHT INTO OOP STREET, LEFT INTO OSBORNE STREET, LEFT INTO WERDA STREET, LEFT INTO INDUSTRY STREET, RIGHT INTO OOP STREET, LEFT FRANK LOUW AVE, BELLVILLE SOUTH AND RETURN ALONG THE SAME ROUTE. ADDITIONAL AUTHORITY

BELLVILLE - BELLVILLE SOUTH

FROM TAXI RANK IN BELLVILLE INTO BELRAIL ROAD, RIGHT INTO MODDERDAM ROAD, LEFT INTO KASSELSVLEI ROAD AND RETURN, RIGHT OR LEFT INDUSTRY ROAD, RIGHT INTO OOP STREET, LEFT INTO OSBORNE AND WERDA AND RETURN, RIGHT INTO INSPAN ROAD, LEFT INTO DURHAM ROAD, LEFT INTO KASSELSVLEI TO STATION. FROM WERDA LEFT INTO INDUSTRY OR LEFT INTO ISCOR, RIGHT INTO OOP INTO BESTER ROAD TO GLENHAVEN LEFT INTO FRAUK LOWW AVENUE, LEFT OR RIGHT INTO KASSELSVLEI TO STATION, OR RETURN ALONG THE SAME ROUTE TO STATION. FROM WERDE RIGHT INTO ISCOR, RIGHT INTO SACKS CIRCLE AND RETURN, RIGHT OR LEFT ONTO ISCOR, LEFT INTO WERDE AND RETURN ALONG OSBORNE TO STATION. FROM SACKS CIRCLE RIGHT OR LEFT INTO PETER BARLOW TO STIKLAND STATION AND RETURN, RIGHT INTO BESTER ROAD, LEFT OR RIGHT INTO GLEUHAVEN ROAD OR CENTRAL DRIVE, RIGHT OR LEFT INTO OTTO MEYER AVENUE, RIGHT OR LEFT INTO GLEUHAVEN AVENUE, LEFT INTO ATHLONE STREET, RIGHT INTO KASSELSVLEI TO STATION OR REVERSE ROUTE THROUGH STIKLAND INDUSTRIAL AVCA, TURN AROUND BEFORE BRIDGE AND RETURN TO STATION. H69 BELLVILLE - GREENLANDS -------FROM TAXI RANK IN BELLVILLE INTO BELRAIL ROAD, RIGHT INTO MODDERDAM ROAD, LEFT INTO YELLOW WOOD ROAD, THROUGH GREENLANDS, RETURN ALONG THE SAME ROUTE TO TAXI RANK IN BELLVILLE, LEFT AT YELLOW WOOD ROAD, RIGHT INTO MODDERDAM NORTH, LEFT INTO MODDERDAM EAST, RIGHT INTO SACKS CIRCLE INDUSTRIA AND RETURN TO TAXI RANK IN BELLVILLE. OP.8248472. (2) MKHONO PHATINTONGA P ID NO 6606235701081. (3) DISTRICT: BELLVILLE. POSTAL ADDRESS: 13278 PEDRO SINGEL, WALLACEDENE, 7570. (4) ADDITIONAL AUTHORITY, PERMIT NO. 1745469/2 FROM MKHONO PHATINTONGA P (15 X PASSENGERS, DISTRICT: BELLVILLE). (5) 1 X 15 PASSENGERS. (6) THE CONVEYANCE OF TAXI PASSENGERS. (7) AUTHORITY: Permit No. 1745469/2 120 BELLVILLE - BELLVILLE SOUTH -----FROM TAXI RANK IN SUID STREET, BELLVILLE, RIGHT INTO CHARL MALAN STREET, RIGHT INTO BELLRAIL ROAD, RIGHT INTO MODDERDAM ROAD, LEFT INTO KASSELSVLEI RIGHT INTO INDUSTRY STREET, RIGHT INTO OOP STREET, LEFT INTO OSBORNE STREET, LEFT INTO WERDA STREET, LEFT INTO INDUSTRY STREET, RIGHT INTO OOP STREET, LEFT INTO FRANK LOUW AVENUE, BELLVILLE SOUTH AND RETURN. H69 BELLVILLE - BOSBOU (GREENLANDS) ------FROM TAXI RANK IN SUID STREET, BELLVILLE, RIGHT INTO CHARL MALAN, RIGHT INTO BELRAIL RIGHT INTO MODDERDAM, LEFT INTO OSBORNE, RIGHT INTO WERDA, LEFT INTO WATERBURY CRESCENT RETURN ALONG THE SAME ROUTE. ADDITIONAL AUTHORITY _____ BELLVILLE - BELLVILLE SOUTH _____ FROM TAXI RANK IN BELLVILLE INTO BELRAIL ROAD, RIGHT INTO MODDERDAM ROAD, LEFT INTO KASSELSVLEI ROAD AND RETURN, RIGHT OR LEFT INDUSTRY ROAD, RIGHT INTO OOP STREET, LEFT INTO OSBORNE AND WERDA AND RETURN, RIGHT INTO INSPAN ROAD, LEFT INTO DURHAM ROAD, LEFT INTO KASSELSVLEI TO STATION. FROM WERDA LEFT INTO INDUSTRY OR LEFT INTO ISCOR, RIGHT INTO OOP INTO BESTER ROAD TO GLENHAVEN LEFT INTO FRAUK LOWW AVENUE, LEFT OR RIGHT INTO KASSELSVLEI TO STATION, OR RETURN ALONG THE SAME ROUTE TO STATION. FROM WERDE RIGHT INTO

ISCOR, RIGHT INTO SACKS CIRCLE AND RETURN, RIGHT OR LEFT ONTO ISCOR, LEFT INTO WERDE AND RETURN ALONG OSBORNE TO STATION. FROM SACKS CIRCLE RIGHT OR LEFT INTO PETER BARLOW TO STIKLAND STATION AND RETURN, RIGHT INTO BESTER ROAD, LEFT OR RIGHT INTO GLEUHAVEN ROAD OR CENTRAL DRIVE, RIGHT OR LEFT INTO OTTO MEYER AVENUE, RIGHT OR LEFT INTO GLEUHAVEN AVENUE, LEFT INTO ATHLONE STREET, RIGHT INTO KASSELSVLEI TO STATION OR REVERSE ROUTE THROUGH STIKLAND INDUSTRIAL AVCA, TURN AROUND BEFORE BRIDGE AND RETURN TO STATION. H69 BELLVILLE - GREENLANDS FROM TAXI RANK IN BELLVILLE INTO BELRAIL ROAD, RIGHT INTO MODDERDAM ROAD, LEFT INTO YELLOW WOOD ROAD, THROUGH GREENLANDS, RETURN ALONG THE SAME ROUTE TO TAXI RANK IN BELLVILLE, LEFT AT YELLOW WOOD ROAD, RIGHT INTO MODDERDAM NORTH, LEFT INTO MODDERDAM EAST, RIGHT INTO SACKS CIRCLE INDUSTRIA AND RETURN TO TAXI RANK IN BELLVILLE. OP.8248474. (2) AGULHAS LENA L ID NO 3606300125086. (3) DISTRICT: BELLVILLE. POSTAL ADDRESS: MIMOSASTRAAT 51, BELLVILLE SUID, 7530. (4) ADDITIONAL AUTHORITY, PERMIT NO. 508754/4 FROM AGULHAS LENA L (13 X PASSENGERS, DISTRICT: BELLVILLE). (5) 1 X 13 PASSENGERS. (6) THE CONVEYANCE OF TAXI PASSENGERS. (7) AUTHORITY: Permit No. 508754/4 120 - BELLVILLE - BELLVILLE SOUTH FROM TAXI RANK IN SUID STREET BELLVILLE, RIGHT INTO CHARL MALAN STREET, RIGHT INTO BELLRAIL ROAD, RIGHT INTO MODDERDAM ROAD, LEFT INTO KASSELSVLEI, RIGHT INTO INDUSTRY STREET, RIGHT INTO OOP STREET, LEFT INTO OSBORNE STREET, LEFT INTO WERDA STREET, LEFT INTO INDUSTRY STREET, RIGHT INTO OOP STREET, LEFT FRANK LOUW AVE, BELLVILLE SOUTH AND RETURN ALONG THE SAME ROUTE. ADDITIONAL AUTHORITY _____ BELLVILLE - BELLVILLE SOUTH _____ FROM TAXI RANK IN BELLVILLE INTO BELRAIL ROAD, RIGHT INTO MODDERDAM ROAD, LEFT INTO KASSELSVLEI ROAD AND RETURN, RIGHT OR LEFT INDUSTRY ROAD, RIGHT INTO OOP STREET, LEFT INTO OSBORNE AND WERDA AND RETURN, RIGHT INTO TNSPAN ROAD, LEFT INTO DURHAM ROAD, LEFT INTO KASSELSVLEI TO STATION. FROM WERDA LEFT INTO INDUSTRY OR LEFT INTO ISCOR, RIGHT INTO OOP INTO BESTER ROAD TO GLENHAVEN LEFT INTO FRAUK LOWW AVENUE, LEFT OR RIGHT INTO KASSELSVLEI TO STATION, OR RETURN ALONG THE SAME ROUTE TO STATION. FROM WERDE RIGHT INTO ISCOR, RIGHT INTO SACKS CIRCLE AND RETURN, RIGHT OR LEFT ONTO ISCOR, LEFT INTO WERDE AND RETURN ALONG OSBORNE TO STATION. FROM SACKS CIRCLE RIGHT OR LEFT INTO PETER BARLOW TO STIKLAND STATION AND RETURN, RIGHT INTO BESTER ROAD, LEFT OR RIGHT INTO GLEUHAVEN ROAD OR CENTRAL DRIVE, RIGHT OR LEFT INTO OTTO MEYER AVENUE, RIGHT OR LEFT INTO GLEUHAVEN AVENUE, LEFT INTO ATHLONE STREET, RIGHT INTO KASSELSVLEI TO STATION OR REVERSE ROUTE THROUGH STIKLAND INDUSTRIAL AVCA, TURN AROUND BEFORE BRIDGE AND RETURN TO STATION. H69 BELLVILLE - GREENLANDS _____

FROM TAXI RANK IN BELLVILLE INTO BELRAIL ROAD, RIGHT INTO MODDERDAM ROAD, LEFT INTO YELLOW WOOD ROAD, THROUGH GREENLANDS, RETURN ALONG THE SAME ROUTE TO TAXI RANK IN BELLVILLE, LEFT AT YELLOW WOOD ROAD, RIGHT INTO MODDERDAM NORTH, LEFT INTO MODDERDAM EAST, RIGHT INTO SACKS CIRCLE INDUSTRIA AND RETURN TO TAXI RANK IN BELLVILLE. OP.8248478. (2) CHRISTIANS LIONEL GEORGE LG ID NO 5607125033081. (3) DISTRICT: BELLVILLE. POSTAL ADDRESS: 15 JULIET CLOSE, STRADFORD PARK, EERSTERIVER, 7100. (4) ADDITIONAL AUTHORITY, PERMIT NO. 502511/4 FROM CHRISTIANS LIONEL GEORGE LG (15 X PASSENGERS, DISTRICT: BELLVILLE). (5) 1 X 15 PASSENGERS. (6) THE CONVEYANCE OF TAXI PASSENGERS. (7) AUTHORITY: Permit No. 502511/4 120 BELLVILLE - BELLVILLE SOUTH FROM TAXI RANK IN SUID STREET BELLVILLE, RIGHT INTO CHARL MALAN STREET, RIGHT INTO BELLRAIL ROAD, RIGHT INTO MODDERDAM ROAD, LEFT INTO KASSELSVLEI, RIGHT INTO INDUSTRY STREET, RIGHT INTO OOP STREET, LEFT INTO OSBORNE STREET, LEFT INTO WERDA STREET, LEFT INTO INDUSTRY STREET, RIGHT INTO OOP STREET, LEFT FRANK LOUW AVENUE, BELLVILLE SOUTH AND RETURN ALONG THE SAME ROUTE. ADDITIONAL AUTHORITY _____ BELLVILLE - BELLVILLE SOUTH _____ FROM TAXI RANK IN BELLVILLE INTO BELRAIL ROAD, RIGHT INTO MODDERDAM ROAD, LEFT INTO KASSELSVLEI ROAD AND RETURN, RIGHT OR LEFT INDUSTRY ROAD, RIGHT INTO OOP STREET, LEFT INTO OSBORNE AND WERDA AND RETURN, RIGHT INTO INSPAN ROAD, LEFT INTO DURHAM ROAD, LEFT INTO KASSELSVLEI TO STATION. FROM WERDA LEFT INTO INDUSTRY OR LEFT INTO ISCOR, RIGHT INTO OOP INTO BESTER ROAD TO GLENHAVEN LEFT INTO FRAUK LOWW AVENUE, LEFT OR RIGHT INTO KASSELSVLEI TO STATION, OR RETURN ALONG THE SAME ROUTE TO STATION. FROM WERDE RIGHT INTO ISCOR, RIGHT INTO SACKS CIRCLE AND RETURN, RIGHT OR LEFT ONTO ISCOR, LEFT INTO WERDE AND RETURN ALONG OSBORNE TO STATION. FROM SACKS CIRCLE RIGHT OR LEFT INTO PETER BARLOW TO STIKLAND STATION AND RETURN, RIGHT INTO BESTER ROAD, LEFT OR RIGHT INTO GLEUHAVEN ROAD OR CENTRAL DRIVE, RIGHT OR LEFT INTO OTTO MEYER AVENUE, RIGHT OR LEFT INTO GLEUHAVEN AVENUE, LEFT INTO ATHLONE STREET, RIGHT INTO KASSELSVLEI TO STATION OR REVERSE ROUTE THROUGH STIKLAND INDUSTRIAL AVCA, TURN AROUND BEFORE BRIDGE AND RETURN TO STATION. H69 BELLVILLE - GREENLANDS _____ FROM TAXI RANK IN BELLVILLE INTO BELRAIL ROAD, RIGHT INTO MODDERDAM ROAD, LEFT INTO YELLOW WOOD ROAD, THROUGH GREENLANDS, RETURN ALONG THE SAME ROUTE TO TAXI RANK IN BELLVILLE, LEFT AT YELLOW WOOD ROAD, RIGHT INTO MODDERDAM NORTH, LEFT INTO MODDERDAM EAST, RIGHT INTO SACKS CIRCLE INDUSTRIA AND RETURN TO TAXI RANK IN BELLVILLE. G34 BELLVILLE - WESBANK _____ VANAF TAXI STAANPLEK TE SUIDSTRAAT BELLVILLE, REGS IN CHARL MALANSTRAAT ΙN BELLRAILWEG, LINKS IN STRANDSTRAAT REGS IN R300, LINKS IN STELLENBOSCH

ARTERIAL, REGS IN WESBANK HOOFSTRAAT, LANGS HOOFSTRAAT TOT BY TAXI

STAANPLEK TE WESBANK OP VOORWAARDE DAT PASSASIERS SLEG AFGELAAI WORD EN TERUG OOR DIESELFDE ROETE. OP.8248481. (2) NOMBEWU GCOBANI G ID NO 7704095441085. (3) DISTRICT: SIMONSTAD. POSTAL ADDRESS: 1029 BOMPOST, LOWER CROSSROAD, 7784. (4) NEW APPLICATION. (5) 1 X 15 PASSENGERS. (6) THE CONVEYANCE OF TAXI PASSENGERS. (7) AUTHORITY: R81 VRYGROND - FISH HOEK -------FROM VRYGROND AVENUE LEFT INTO PRINCE GEORGE RIGHT INTO SUNRISE CIRCLE (R310) BECOMING ROYAL ROAD, LEFT INTO BEACH ROAD, BECOMING ATLANTIC ROAD, LEFT INTO MAIN ROAD (M4) ALONG MAIN ROAD, LEFT INTO BEACH ROAD TO FISH HOEK TAXI RANK AND RETURN FROM FISH HOEK TAXI RANK RIGHT STATION ROAD RIGHT INTO MAIN ROAD FOLLOW THE SAME ROUTE TO VRYGROND. THE HOLDER OF THIS OPERATING LICENCE IS ALLOWED TO DROP AND PICK UP PASSENGERS ON THE WESTERN SIDE OF MUIZENBERG STATION. R82 VRYGROND - KHAYELITHSA FROM VRYGROND AVENUE LEFT INTO PRINCE GEORGE DRIVE (M5) LEFT TO BADEN POWELL DRIVE LEFT INTO SWARTKLIP ROAD RIGHT INTO STEVE BIKO STREET RIGHT INTO BUKWAYO ROAD RIGHT INTO NCUMO ROAD RIGHT INTO FUNZA ROAD LEFT INTO OSCAR MPETHA ROAD RIGHT INTO TAMBO ROAD RIGHT STEVE TSHWETE ROAD LEFT INTO WALTER SISULU ROAD LEFT INTO FUTHUKA ROAD LEFT INTO LANSDOWNE ROAD LEFT INTO PAMA ROAD RIGHT INTO MEW WAY ROAD RIGHT INTO LANSDOWNE ROAD LEFT TNTO SWARTKLIP ROAD RIGHT INTO BADEN POWELL DRIVE RIGHT INTO PRINCE GEORGE DRIVE RIGHT INTO VRYGROND AVENUE. R83 VRYGROND - UMTATA _____ FROM VRYGROND AVENUE LEFT INTO PRINCE GEORGE DRIVE LEFT INTO BADEN POWELL DRIVE LEFT N2 LEFT ONTO R300 RAMP ONTO N1 TO BEAUFORT WEST, GRAAF REINET, CRADOCK, SADA, QUEENSTOWN, LADY FRERE, COFIMVABA, TSOMO, ENGCOBO, DORDRECHT, INDWE, ELLIOT, UGIE, MACLEAR, TSOLO, QUMBA, MOUNT FRERE, MOUNT FLETCHER, MATATIELE, KOKSTAD, PEARSTON, ADELAIDE, FORT BEAUFORT, ALICE, PEDDIE, KING WILLIAMS TOWN, EAST LONDON, BUTTERWORTH, CENTANE, IDUTYWA, WILLOWVALE TO UMTATA AND RETURN VIA THE SAME ROUTE. OP.8248485. (2) ADAMS MOGAMMAD ARMIEN MA ID NO 8106225263083. (3) DISTRICT: CAPE TOWN. POSTAL ADDRESS: 26 DEVON STREET, WOODSTOCK, 7925. (4) NEW APPLICATION. (5) 1 X 4 PASSENGERS. (6) THE CONVEYANCE OF TOURISTS. (7) AUTHORITY: TOURIST SERVICE _____ FROM POINTS WITHIN A RADIUS OF 35 KM FROM GRAND CENTRAL, CAPE TOWN TO POINTS WITHIN A RADIUS OF 150 KM AND RETURN. OP.8248488. (2) SAUDI THULANI T ID NO 7511125458082. (3) DISTRICT: BELLVILLE. POSTAL ADDRESS: CODETA SOLOMON TSHUKU AVE, SITE C, KHAYELITSHA, 7784. (4) NEW APPLICATION. (5) 1 X 14 PASSENGERS. (6) THE CONVEYANCE OF OTHER. (7) AUTHORITY: CHARTER SERVICE _____ FROM PICK UP POINTS WITHIN A RADIUS OF 30KM FROM PLACE OF BUSINESS SITUATED

AT 21321 BLOEKOMBOS KRAAIFONTEIN TO POINTS WITHIN RSA AND RETURN. OP.8248501. (2) MAPANYA MT ID NO 4803145571082. (3) DISTRICT: WYNBERG. POSTAL ADDRESS: NY 112- 98, GUGULETU, 7750. (4) NEW APPLICATION. (5) 1 X 7 PASSENGERS. (6) THE CONVEYANCE OF OTHER. (7) AUTHORITY: CHARTER SERVICE -----FROM THE PICK UP POINTS WITHIN THE RADIUS OF 50KM FROM THE PLACE OF BUSINESS WHICH IS SITUATED AT NO 98 NY112 GUGULETU TO POINTS WITHIN THE REPUBLIC OF SOUTH AFRICA AND RETURN. OP.8248502. (2) GEORGE MMANGALISO MARK MM ID NO 9208115274086. (3) DISTRICT: WYNBERG. POSTAL ADDRESS: ILITHA PARK, KHAYELITSHA, KHAYELITSHA, 7784 C/O MASI TAXI ASSOCIATION FISH HOEK P O BOX 1400, MASIPHUMELELE, FISH HOEK, 7974. (4) NEW APPLICATION. (5) 1 X 22 PASSENGERS. (6) THE CONVEYANCE OF OTHER. (7) AUTHORITY: CHARTER SERVICE _____ FROM PICK UP POINTS SITUATED WITHIN A RADIUS OF 35 KM FROM PLACE OF BUSINESS SITUATED AT 80 MTHAWELANGA STREET, ILITHA PARK, KHAYELITHA TO POINTS WITHIN THE RSA AND RETURN. OP.8248503. (2) ADAMS MICHAEL ABRAHAM MA ID NO 7904145084089. (3) DISTRICT: KUILSRIVIER. POSTAL ADDRESS: BETTY STREET, AVONWOOD, KUILSRIVER, 7580 C/O MASI TAXI ASSOCIATION FISH HOEK P O BOX 1400, MASIPHUMELELE, FISH HOEK, 7974. (4) NEW APPLICATION. (5) 1 X 16 PASSENGERS. (6) THE CONVEYANCE OF OTHER. (7) AUTHORITY: CHARTER SERVICE _____ FROM PICK UP POINTS SITUATED WITHIN A RADIUS OF 35 KM FROM PLACE OF BUSINESS SITUATED AT 6 GROOT DRIF, BETTY STREET, AVONWOOD, KUILSRIVER TO POINTS WITHIN THE RSA AND RETURN. OP.8248506. (2) GORDON MS ID NO 6502270093080. (3) DISTRICT: STELLENBOSCH. POSTAL ADDRESS: 5 LIBERTAS AVENUE, KARINDAL, STELLENBOSCH, 7600. (4) NEW APPLICATION. (5) 1 X 8 PASSENGERS. (6) THE CONVEYANCE OF OTHER. (7) AUTHORITY: THE BRAAK - THE ENTRANCE TO LANSERAC HOTEL -----THE BRAAK TO PLEIN STREET TO VAN RIEBEECK, LEFT INTO JONKERSHOEK ROAD ALL THE WAY TO THE LANZERAC HOTEL GATES IN BOSCH - EN - DAL STREET. LANDMARKS CENTRE TOWN STELLENBOSCH, STUDENTS HOSTELS - UNIVERSITY OF STELLENBOSCH, BOLAND COLLEGE HIGH AND PRIMARY SCHOOLS STELLENBOSCH AND LANZERAC HOTEL. LANZERAC HOTEL GATES - THE BRAAK (DE AKKER) _____ LANZERAZ HOTEL GATES TO MARTISON STREET DOWN MERRIMAN AVENUE LEFT INTO BIRD-STREET BACK TO THE BRAAK. (AFTER 8PM TO INCLUDE DE AKKER) FROM THE BRAAK IN BIRD STREET TO DORPSTREET RIGHT DOWN DORPSTREET TO DE AKKER. FROM DE AKKER TO FOLLOW ROUTE 1 - LANDMARKS - TWEE PICKE STUDENT ACCOMMODATION, LANGVERWACHT OLD AGE HOME, STELLENBOSCH HIGH AND PRIMARY SCHOOL, STUDENT HOSTELS, STATE HOSPITAL UNIVERSITY OF STELLENBOSCH CAMPUS DOWNTOWN STELLENBOSCH INFORMAL MARKET. TIME-TABLE _____ 07:00AM - 22:00

24:00 - 02:00

OP.8248507. (2) GORDON MS ID NO 6502270093080. (3) DISTRICT: STELLENBOSCH. POSTAL ADDRESS: 5 LIBERTAS AVENUE, KARINDAL, STELLENBOSCH, 7600. (4) NEW APPLICATION. (5) 1 X 8 PASSENGERS. (6) THE CONVEYANCE OF OTHER. (7) AUTHORITY: THE BRAAK - THE ENTRANCE TO LANSERAC HOTEL _____ THE BRAAK TO PLEIN STREET TO VAN RIEBEECK, LEFT INTO JONKERSHOEK ROAD ALL THE WAY TO THE LANZERAC HOTEL GATES IN BOSCH - EN - DAL STREET. LANDMARKS CENTRE TOWN STELLENBOSCH, STUDENTS HOSTELS - UNIVERSITY OF STELLENBOSCH, BOLAND COLLEGE HIGH AND PRIMARY SCHOOLS STELLENBOSCH AND LANZERAC HOTEL. LANZERAC HOTEL GATES - THE BRAAK (DE AKKER) ------LANZERAZ HOTEL GATES TO MARTISON STREET DOWN MERRIMAN AVENUE LEFT INTO BIRD-STREET BACK TO THE BRAAK. (AFTER 8PM TO INCLUDE DE AKKER) FROM THE BRAAK IN BIRD STREET TO DORPSTREET RIGHT DOWN DORPSTREET TO DE AKKER. FROM DE AKKER TO FOLLOW ROUTE 1 - LANDMARKS - TWEE PICKE STUDENT ACCOMMODATION, LANGVERWACHT OLD AGE HOME, STELLENBOSCH HIGH AND PRIMARY SCHOOL, STUDENT HOSTELS, STATE HOSPITAL UNIVERSITY OF STELLENBOSCH CAMPUS DOWNTOWN STELLENBOSCH INFORMAL MARKET. TIME-TABLE _____ 07:00AM - 22:00 24:00 - 02:00OP.8248513. (2) GANIEF RIDWAN E ID NO 6704135121086. (3) DISTRICT: CAPE TOWN. POSTAL ADDRESS: 24 GREATMORE STREET, WOODSTOCK, 7925. (4) NEW APPLICATION. (5) 1 X 5 PASSENGERS. (6) THE CONVEYANCE OF OTHER. (7) AUTHORITY: METERED TAXI SERVICE _____ FROM D.F. MALAN RANK, CAPE TOWN TO POINTS WITHIN AN AREA WITH A RADIUS OF 35 KM OF CAPE TOWN AND RETURN. TARIFF FLAG FALL: R2,00 WAITING TIME: R48,00 PER KM: R10,00 OP.8248514. (2) SHAHEED OVERMEYER S ID NO 7206115108082. (3) DISTRICT: CAPE TOWN. POSTAL ADDRESS: 3 DUNE STREET, SANTANA, EERSTE RIVER, 7100. (4) NEW APPLICATION. (5) 1 X 5 PASSENGERS. (6) THE CONVEYANCE OF OTHER. (7) AUTHORITY: METERED TAXI FROM D.F MALAN RANK, CAPE TOWN TO POINTS WITHIN THE RADIUS OF 35KM OF CAPE TOWN AND RETURN. TARIFF _____ START (FLAGFALL) R2.00 FOR EACH KM.... R10.00 WAITING TIME: FOR EVERY HOUR WAITING TIME....R48.00 (ONLY TO BE CHA4RTGED WHEN THE HIRER REQUEST THE TAXI TO WAIT) LUGGAGE: FOR THE FIRST 25KG..... NO CHARGE EVERY EXTRA 25JG OR PART THEREOF...30C

OP.8248534. (2) S F LONGHAULS CC SF ID NO 200821484223. (3) DISTRICT: WYNBERG. POSTAL ADDRESS: 113 ELEVENTH AVE, RETREAT, RETREAT, 7945 C/O E ARIEFDIEN P O BOX 251, OTTERY, 7808. (4) NEW APPLICATION. (5) 1 X 14 PASSENGERS. (6) THE CONVEYANCE OF OTHER. (7) AUTHORITY: CHARTER SERVICE _____ FROM PICK UP POINTS WITHIN A RADIUS OF 50KM FROM PLACE OF BUSINESS SITUATED AT 113 ELEVENTH AVENUE RETREAT TO POINTS WITHIN RSA AND RETURN. TOURIST SERVICE -----FROM PICK UP POINTS WITHIN A RADIUS OF 50KM FROM PLACE OF BUSINESS SITUATED AT 113 ALEVENTH AVENUE RETREAT TO POINTS WITHIN RSA AND RETURN. OP.8248536. (2) S F LONGHAULS CC SF ID NO 200821484223. (3) DISTRICT: WYNBERG. POSTAL ADDRESS: 113 ELEVENTH AVE, RETREAT, RETREAT, 7945 C/O E ARIEFDIEN P O BOX 251, OTTERY, 7808. (4) NEW APPLICATION. (5) 1 X 14 PASSENGERS. (6) THE CONVEYANCE OF OTHER. (7) AUTHORITY: CHARTER SERVICE _____ FROM PICK UP POINTS A RADIUS OF 50KM FROM PLACE OF BUSINESS SITUATED AT 113 ELEVENTH AVENUE RETREAT TO POINTS WITHIN RSA AND RETURN. TOURIST SERVICE -----FROM PICK UP POINTS WITHIN A RADIUS OF 50KM FROM PLACE OF BUSINESS SITUATED AT 113 ELEVENTH AVENUE RETREAT TO POINTS WITHIN RSA AND RETURN. OP.8248538. (2) FISHER MAWADDA M ID NO 7608120219087. (3) DISTRICT: STRAND. POSTAL ADDRESS: 51 FORTUIN STREET, RUSTHOF, STRAND, 7140. (4) NEW APPLICATION. (5) 1 X 10 PASSENGERS. (6) THE CONVEYANCE OF OTHER. (7) AUTHORITY: CHARTER SERVICE _____ VANAF STRAND NA PUNTE GELEE BINNE DIE WESKAAP EN TERUG SCHOLAR SERVICE _____ VANAF HUL WONINGS GELEE TE RUSTHOF-GUSTROWN ERIZAVILLE, CASSABLANCO-BROADLANDSPARK , HELDERBERG PARK-SERCER PARK (STRAND) ASOOK TEMPRANCE TOWN (GORDONSBAAI) NA MOSLEM LAERSKOOL GELEE TE NOLTE STRAAT, STRAND EN TERUG. TYDTAFEL SOGGENS AFLAAI 06H30 09H00 SMIDDAE AFLAAI 12H00 15H30 OP.8248550. (2) TEMOORE SEDICK S ID NO 8606105079087. (3) DISTRICT: CAPE TOWN. POSTAL ADDRESS: 22 SURBURN WALK, HANOVER PARK, 7780. (4) AMENDMENT OF TIMETABLES, PERMIT NO. 500842/14 FROM TEMOORE SEDICK S (6 X PASSENGERS, DISTRICT: CAPE TOWN). (5) 1 X 6 PASSENGERS. (6) THE CONVEYANCE OF TAXI PASSENGERS. (7) AUTHORITY: Permit No. 500842/14 TAXI PASSENGERS -WITHIN AN AREA WITH A RADIUS OF 10 KM OF TAXI RANK CENTRAL AREA, CAPE TOWN .

FOR OPERATIONS WITHIN THE AREA AS SPECIFIED IN THE ABOVE LICENCE: (I) START (FLAG FALL) 2,00 (II) FOR EACH KILOMETRE OR PART THEREOF......R7,00 WAITING TIME: _____ FOR EVERY ONE MINUTE WAITING TIME 10C (ONLY TO BE CHARGED WHEN THE HIRER REQUESTS THE TAXI TO WAIT) LUGGAGE: _____ FOR THE FIRST 25 (TWENTY FIVE) KILOGRAMS NO CHARGE FOR EVERY EXTRA 25 (TWENTY FIVE) KILOGRAMS OR PART THERE OF 20C SPECIAL CONDITIONS: _____ 1. THE FARE SHALL BE CALCULATED FROM THE TIME THE PASSENGER ENTERS THE TAXI. NO CHARGE SHALL BE MADE FROM THE PASSENGER'S DESTINATION BACK TO THE RANK OR DEPOT. 2. THE SCALE OF CHARGES SHALL BE DISPLAYED ON BOTH BACK DOORS OF VEHICLE. CONDITIONS TO BE IMPOSED ON THIS METER TAXI OPERATING LICENCE IN TERMS OF SECTION 57(5) OF THE NLTA. _____ ___ A. THAT NO PASSENGERS ARE PICKED UP AT ANY MUNICIPAL RANK EXCEPT FOR THE RANK(S) SPECIFIED ON THE OPERATING LICENSE. B. THE HOLDER OF THIS LICENCE IS PROHIBITED FROM ENTERING INTO ANY AGREEMENT WHEREBY ANOTHER PARTY IS PERMITTED TO UNDERTAKE ROAD TRANSPORTATION FOR OWN GAIN UNDER AUTHORITY OF THIS LICENCE. C. THE AUTHORITY IS REVIEWABLE AT ANY TIME. D. THE FARE SHALL BE CALCULATED FROM THE TIME THE PASSENGERS ENTERS THE TAXI. NO CHARGE SHALL BE MADE FROM THE PASSENGER'S DESTINATION BACK TO THE RANK OR DEPOT. E.THE SCALE OF CHARGES SHALL BE DISPLAYED ON BOTCH BACK DOORS OF THE VEHICLE. F. THERE MUST AT ALL TIMES BE A SEALED METER IN THE VEHICLE. G. REGARDLESS OF THE NUMBER OF PASSENGERS CARRIED, THE FARE AS DETERMINED BY THE METER WILL BE APPLIED. H. ANY PARTICULAR JOURNEY MAY BE OPERATED AT A FARE NOT DETERMINED BY THE METER IF THE FARE FOR THAT JOURNEY HAS BEEN AGREED UPON BEFORE THE JOURNEY BEGINS, BUT THE METER MUST BE KEPT RUNNING FOR THE INFORMATION OF PASSENGERS. I. THAT THE SERVICE AUTHORIZED BY THE OPERATING LICENCE IS PROVIDED ON A DAILY BASIS. WHERE THE VEHICLE IS INOPERATIVE FOR A PERIOD OF MORE THAN Α WEEK, THE ONUS IS ON THE OPERATOR TO INFORM THE REGULATORY ENTITY AND THE OFFICE OF THE PROVINCIAL TRANSPORT REGISTRAR OF SUCH INACTIVITY. J. THAT THE SERVICE AUTHORIZED BY THE OPERATING LICENCE IS PROVIDED WITH Α VEHICLE THAT IS AT ALL TIMES COMPLIANT WITH THE CONDITIONS OF THE NATIONAL. ROAD TRAFFIC ACT (93 OF 1996) AND THE NATIONAL LAND TRANSPORT ACT (ACT 5 OF 2009). K. THAT THE SERVICE AUTHORIZED BY THE OPERATING LICENCES IS AT ALL TIMES

PROVIDED IN A MANNER THAT IS SAFE FOR PASSENGERS AND THAT PASSENGERS ARE ΑТ ALL TIMES TREATED WITH RESPECT AND DIGNITY. L. THAT THE OPERATING LICENCE ONLY BE USED IN RESPECT OF THE VEHICLE SPECIFIED THEREIN. M. THE OPERATOR MUST ENSURE THAT THE DRIVER OF THE VEHICLE SPECIFIED IN THE OPERATING LICENCE IS PROPERLY LICENCED AND HOLD THE REQUIRED PROFESSIONAL DRIVING PERMIT (PRDP). N. THAT THE OPERATOR AND HIS OR HER AUTHORISED EMPLOYEE ALWAYS MAINTAIN GOOD RELATIONS WITH THE GOVERNMENT DEPARTMENTS. O. THE OPERATOR OR HIS OR HER AUTHORISED EMPLOYEES MAY NOT THREATEN OR INTIMIDATE ANY PERSON OR FELLOW OPERATORS. P. WHERE THE OPERATOR OR HIS OR HER AUTHORISED EMPLOYEES IS INVOLVED IN VIOLENT CONFRONTATIONS, THE OPERATING LICENCE WILL BE SUMMARILY CANCELLED USING THE PROVISIONS OF SECTION 79 OF THE NLTA. Q. THE OPERATOR AND HIS OR HER AUTHORISED EMPLOYEES MAY NOT DISRUPT ANY GOVERNMENT MEETINGS. R. IF THE OPERATING LICENCE SPECIFIES AN AREA FOR PICKING UP PASSENGERS SUCH A VEHICLE MAY: LEAVE THE AREA OR ZONE DESCRIBED IN THE OPERATING LICENCE IF, ON THE RETURN JOURNEY, IT IS TO CARRY THE SAME PASSENGERS THAT IT CARRIES ON THE OUTWARD JOURNEY OR IF THE VEHICLE IS TO RETURN TO THAT AREA EMPTY; AND PICK UP PASSENGERS OUTSIDE THAT AREA OR ZONE IF THE FARE IS PRE-BOOKED AND THE PASSENGERS WILL RETURN TO SUCH AREA. GENERIC CONDITIONS A). A DUPLICATE ORIGINAL OPERATING LICENCE MARKED "FOR THE FILE" HAS BEEN ISSUED FOR THE SAME VEHICLE. THE SERIAL NUMBER OF THIS FACE VALUE DOCUMENT IS 8493106 THIS DUPLICATE DOCUMENT MUST BE KEPT IN A SAFE PLACE BY THE OPERATOR (NOT IN THE VEHICLE) AND CANNOT BE USED TO PROVIDE ANY FORM OF PUBLIC TRANSPORT SERVICE. B). WHERE THE ORIGINAL OPERATING LICENCE "MARKED FOR THE VEHICLE" IS LOST OR DAMAGED, THE HOLDER MUST IMMEDIATELY APPLY FOR A DUPLICATE OPERATING LICENCE. THE DUPLICATE ORIGINAL OPERATING LICENCE MARKED "FOR THE FILE" MAY HOWEVER BE USED BY THE OPERATOR DURING COURT CASES TO SHOW THAT THE VEHICLE IS LINKED TO A VALID OPERATING LICENCE. C). WHERE THE DUPLICATE ORIGINAL OPERATING LICENCE MARKED "FOR THE FILE" IS USED TO PROVIDE A PUBLIC TRANSPORT SERVICE WITH A VEHICLE NOT SPECIFIED THEREIN (DIFFERENT REGISTRATION, CHASSIS OR ENGINE NUMBER), THE OPERATING LICENCE WILL BE SUMMARILY WITHDRAWN USING THE PROVISIONS OF SECTION 79 OF THE NATIONAL LAND TRANSPORT ACT (ACT NO.5 OF 2009). IN SUCH CASES, THE OPERATOR WILL HAVE TO SURRENDER BOTH ORIGINAL OPERATING LICENCES AS WELL AS DISTINGUISHING MARKS RELATING TO THE SERVICE. D) THE VEHICLE SPECIFIED IN THIS OPERATING LICENCE MUST EITHER BE REGISTERED IN THE NAME OF THE OPERATING LICENCE HOLDER OR THE HOLDER MUST BE REGISTERED AS THE OPERATOR OF THAT VEHICLE IN TERMS OF A VEHICLE LEASE AGREEMENT. WHERE SUCH A LEASE AGREEMENT IS TERMINATED PREMATURELY THE OPERATING LICENCE WILL BE SUSPENDED UNTIL A NEW VEHICLE IS PROCURED OR UNTIL A NEW LEASE AGREEMENT IS ENTERED INTO.

AMENDMENT OF TARRIF

_____ START (FLAG FALL)R2,00 FOR EACH KILOMETRE.....R10,00 WAITING TIME: FOR EVERY HOUR WAITING TIME......R48,00 (ONLY TO BE CHARGED WHEN THE HIRER REQUEST THE TAXI TO WAIT) LAGGAGE: FOR THE FIRST 25 KILOGRAMS.....NO CHARGE EVERY EXTRA 25 KILOGRAMS OR PART THEREOF.....R2,00 OP.8248553. (2) GXILISHE V H VH ID NO 6706215630084. (3) DISTRICT: WYNBERG. POSTAL ADDRESS: 3199 MPUNGUTYE STREET, OLD CROSS ROADS, NYANGA, 7750. (4) NEW APPLICATION. (5) 1 X 14 PASSENGERS. (6) THE CONVEYANCE OF OTHER. (7) AUTHORITY: CHARTER SERVICE -----FROM PICK UP POINTS WITHIN A RADIUS OF 25KM FROM PLACE OF BUSINESS SITUATED AT NO 3199 MPUNGUTYE STREET, OLD CROSSROADS, NYANGA EAST TO PLACES WITHIN THE RSA AND RETURN ALONG THE SAME ROUTE. OP.8248556. (2) MANIE ADAMS M ID NO 5106015127087. (3) DISTRICT: KUILSRIVIER. POSTAL ADDRESS: 6 APPLE BY STREET, WESBANK, KUISLRIVER, 7580. (4) NEW APPLICATION. (5) 1 X 16 PASSENGERS. (6) THE CONVEYANCE OF OTHER. (7) AUTHORITY: CHARTER SERVICE _____ FROM PICK UP POINTS WITHIN A RADIUS OF 10KM FROM PLACE OF BUSINESS SITUATED AT NO 6 APPLE BY STREET, WESBANK, KUILSRIVER TO POINTS WITHIN THE RSA AND RETURN. OP.8248560. (2) MPAPELA N I NI ID NO 6908200884086. (3) DISTRICT: WYNBERG. POSTAL ADDRESS: VINEYARD HOSTEL, ZONE 16 ROOM 21, LANGA, 7455. (4) NEW APPLICATION. (5) 1 X 16 PASSENGERS. (6) THE CONVEYANCE OF OTHER. (7) AUTHORITY: CHARTER SERVICE _____ FROM PICK UP POINTS WITHIN A RADIUS OF 100KM FROM PLACE OF BUSINESS SITUATED AT VINYARD HOSTEL, ZONE 16, ROOM 21, LANGA TO POINTS WITHIN THE RSA AND RETURN ALONG THE SAME ROUTE. OP.8248564. (2) WALTERS CR ID NO 5311055768085. (3) DISTRICT: WYNBERG. POSTAL ADDRESS: 28 TAAIBOSS STREET, BONTEHEUWEL, BONTEHEUWEL, 7764. (4) NEW APPLICATION. (5) 1 X 15 PASSENGERS. (6) THE CONVEYANCE OF OTHER. (7) AUTHORITY: CHARTER SERVICE _____ FROM PICK UP POINTS WITHIN A RADIUS OF 50KM FROM PLACE OF BUSINESS SITUATED AT 28 TAAIBOSCH STREET BONTEHEUWEL TO POINTS WITHIN RSA AND RETURN. OP.8248568. (2) MATOKAZI RICHARD R ID NO 6206126095089. (3) DISTRICT: KUILSRIVIER. POSTAL ADDRESS: 37 FILMOR STREET, WESBANK, KUILSRIVIER, 7581. (4) ADDITIONAL AUTHORITY, PERMIT NO. 1761417/2 FROM MATOKAZI RICHARD R (9 X PASSENGERS, DISTRICT: KUILSRIVIER). (5) 1 X 9 PASSENGERS. (6) THE CONVEYANCE OF TAXI PASSENGERS. (7) AUTHORITY: Permit No. 1761417/2 37 MFULENI - BLACKHEATH -------

FROM TAXI RANK AT MAIN ROAD, MFULENI, LEFT INTO EERSTE RIVER ROAD, RIGHT AFTER 4-WAY STOP IN BUTSKOP ROAD, LEFT INTO RANGE ROAD TO BLACKHEATH RAILWAY STATION BLACKHEATH AND RETURN ALONG THE SAME ROUTE. 470 MFULENI - KUILSRIVER _____ FROM TAXI RANK IN MAIN ROAD, MFULENI, LEFT INTO EERSTE RIVER ROAD, LEFT INTO ROTTERDAM ROAD, RIGHT INTO NOOIENSFONTEIN ROAD, RIGHT INTO CARINUS ROAD, LEFT INTO TAXI RANK IN KUILSRIVER AND RETURN ALONG THE SAME ROUTE. ADDITIONAL AUTHORITY ------408 MFULENI - BELLVILLE _____ FROM TAXI RANK IN MAIN ROAD MFULENI, LEFT INTO EERSTE RIVER WAY, LEFT TNTO ROTTERDAM ROAD, LEFT INTO HINDLE ROAD, RIGHT INTO SILVERSAND, LEFT INTO NELSON MANDELA DRIVE, RIGHT INTO OFF-RAMP TO R300, INTO R300, LEFT INTO STRAND ROAD WHICH BECOMES VOORTREKKER ROAD, LEFT INTO BELLRAIL ROAD AT STIKLAND, ALONG BELLRAIL ROAD OVER MODDERDAM ROAD INTO BELLVILLE TAXI RANK BELLVILLE AND RETURN ALONG THE SAME ROUTE. D89 MFULENI - EAST LONDON _____ FROM TAXI RANK IN MAIN ROAD MFULENI, INTO MAIN ROAD, LEFT INTO EERSTE RIVER WAY, LEFT INTO ROTTERDAM ROAD, LEFT INTO HINDLE ROAD, RIGHT ONTO R300, ONTO N1, ALONG N1 TO BEAUFORT WEST, RIGHT INTO R61, ALONG R61 TO EAST LONDON AND RETURN ALONG THE SAME ROUTE. E55 MFULENI - UMTATA _____ FROM TAXI RANK IN MFULENI, INTO MAIN ROAD, LEFT INTO EERSTE RIVER WAY, LEFT INTO ROTTERDAM ROAD, LEFT INTO HINDLE ROAD, RIGHT ONTO R300, ONTO N1, ALONG N1 TO BEAUFORT WEST, RIGHT INTO R61, ALONG R61 TO UMTATA WHICH BECOMES MAIN ROAD UMTATA, TO TAXI RANK IN MAIN ROAD UMTATA AND RETURN ALONG THE SAME ROUTE. E56 MFULENI - MACLEAR _____ FROM TAXI RANK IN MFULENI, INTO MAIN ROAD, LEFT INTO EERSTE RIVER WAY, LEFT INTO ROTTERDAM ROAD, LEFT INTO HINDLE ROAD, RIGHT ONTO R300, ONTO N1, ALONG N1 TO HANOVER, RIGHT INTO R56, ALONG R56 TO TAXI RANK IN MACLEAR AND RETURN ALONG THE SAME ROUTE. E57 MFULENI - PORT ELIZABETH ------FROM TAXI RANK IN MFULENI, INTO MAIN ROAD, RIGHT INTO EERSTE RIVER WAY, LEFT ONTO N2, ALONG N2 TO PORT ELIZABETH, LEFT INTO IBHAYI, OVER UITENHAGE ROAD, INTO NTSHEKISA ROAD, LEFT INTO NORBONGO ROAD TO TAXI RANK AT NJOLI SQUARE PORT ELIZABETH AND RETURN ALONG THE SAME ROUTE. Q79 MFULENI - GATYANE WILLOWVALLE _____

FROM MFULENI TAXI RANK IN MAIN ROAD LEFT INTO EERSTERIVER WAY LEFT INTO

ROTTERDAN ROAD LEFT INTO MIDDLE ROAD RIGHT INTO R300 ONTO N1 ALONG INTO BEAUFORT WEST RIGHT INTO R61, COFIMVABA TURN RIGHT INTO TSOMO, NGOAMAKWE, BUTTERWORTH, IDUTYWA TURN RIGHT R410, GATYANE SUNSHINE RAND, WILLOWVALE AND RETURN. Q78 MFULENI - IDUTYWA FROM MFULENI TAXI RANK IN MAIN ROAD LEFT INTO EERSTERIVER WAY LEFT INTO ROTTERDAM ROAD LEFT INTO MIDDLE ROAD RIGHT INTO R300 ONTO N1 ALONG INTO BEUAFORT WEST RIGHT INTO R61, COFIMVABA TURN RIGHT TO TSOMO, MGQAMAKWE, BUTTERWORTH, IDUTYWA AND RETURN ALONG THE SAME ROUTE. M18 MFULENI - SOMERSET WEST _____ FROM TAXI RANK MAIN ROAD, MFULENI, TURN RIGHT INTO EERSTE RIVER WAY, TURN LEFT INTO OLD FAURE ROAD, TURN RIGHT ALONG BADEN POWELL DRIVE, TURN LEFT INTO N2, TURN LEFT INTO VICTORIA ROAD, TURN RIGHT INTO ANDRIES PRETORIUS STREET, TURN LEFT INTO CHURCH STREET INTO OK BAZAAR TAXI RANK, SOMERSET WEST AND RETURN VIA THE SAME ROUTE. M17 MFULENI - STELLENBOSCH _____ FROM MFULENI TAXI RANK IN MAIN ROAD, RIGHT INTO EERSTE RIVER WAY, LEFT INTO OLD FAURE ROAD, LEFT INTO BADEN POWELL DRIVE, ONTO R310 ALONG RIGHT IN R44. LEFT WITH BILL STREET, LEFT INTO BIRD STREET AT TAXI RANK AND RETURN ALONG THE SAME ROUTE. OP.8248569. (2) RARAZA ZWELIBANZI JAMES ZJ ID NO 5212125662086. (3) DISTRICT: WYNBERG. POSTAL ADDRESS: BLOCK 3 L68, ZONE 2, LANGA, 7456. (4) NEW APPLICATION. (5) 1 X 16 PASSENGERS. (6) THE CONVEYANCE OF TAXI PASSENGERS. (7) AUTHORITY: 11 LANGA - MOWBRAY _____ FROM TAXI RANK AT LANGA OPPOSITE MUNICIPAL OFFICES, ALONG WASHINGTON DRIVE, LEFT INTO BHUNGA ROAD, RIGHT INTO N2, SETTLERS WAY, LEFT AT MOWBRAY OFF-RAMP, LEFT INTO MAIN ROAD, LEFT INTO STATION ROAD TO TAXI RANK AT MOWBRAY AND RETURN ALONG THE SAME ROUTE. 158 LANGA - ATHLONE _____ FROM TAXI RANK AT LANGA OPPOSITE MUNICIPAL OFFICES, ALONG WASHINGTON DRIVE, LEFT INTO BHUNGA ROAD, RIGHT INTO N2, LEFT INTO JAN SMUTS DRIVE, ALONG JAN SMUTS DRIVE, ACROSS KLIPFONTEIN ROAD, RIGHT INTO ADEN ROAD TO ATHLONE RAILWAY STATION AND RETURN ALONG THE SAME ROUTE. OP.8248575. (2) FETUMANE TEMBALETU T ID NO 8911256096082. (3) DISTRICT: HERMANUS. POSTAL ADDRESS: ZWELIHLE, HERMANUS, HERMANUS, 7200. (4) NEW APPLICATION. (5) 1 X 16 PASSENGERS. (6) THE CONVEYANCE OF OTHER. (7) AUTHORITY: CHARTER SERVICE _____ FROM PICK UP POINTS SITUATED WITHIN A RADIUS OF 35 KILOMETERS FROM PLACE OF BUSINESS SITUATED AT 429 MFUNDO ZWELIHLE 7200 TO POINTS WITHIN THE RSA AND

RETURN.

OP.8248578. (2) MBANGENI S.A. ID NO 8212246362084. (3) DISTRICT: CERES. POSTAL ADDRESS: G17 ZIBONELE STR, NDULI, CERES, 6835. (4) NEW APPLICATION. (5) 1 X 14 PASSENGERS. (6) THE CONVEYANCE OF TAXI PASSENGERS. (7) AUTHORITY: Q99 OP-DIE-BERG, DISTRIK CERES - CERES -----VANAF TAXI STAANPLEK TE BERGSIGSTRAAT, OP DIE BERG REGS IN R303, WADRIF, DE HOEK, ROCKLANDS, PARYS, EBENEZER, DE KRUIS, MOLENRIVIER, ESPERANTO, ELANDSFONTEIN, DRIEFONTEIN, DIE ERG, MALABAR FARM, LONG ACRES, LOCH LYNNE, ODESSA, WINKELHAAK, APPELKLOOF, BOKVELDSKLOOF, NOOITGEDACHT TOTBY TAXI STAANPLEK VOSSTRAAT, CERES TERUG OOR DIESELFDE ROETE. R1 OP-DIE-BERG, DISTRIK CERES - VISGAT, AGTER WITZENBERG ______ VANAF TAXI STAANPLEK TE BERGSIGSTRAAT OP DIE BERG REGS IN R303, LINKS AFDELINGSPAD 1468 NA SLAGBOOM, STERKWATER, DE VLAKTE, WELGEMEEN, EBENHAEZER, BOKVELDS KWEKERY, ROSENDALFONTEIN, KLEIN BEGIN, DENNEKRUIN, DIE EIKE, PANORAMA, PAARDEKLOOF, WAKKERSTROOM, VASTRAP, OU PLAAS, DDORINGKRAAL, VISGAT EN TERUG OOR DIESELFDE ROETE. R2 OP-DIE-BERG, DISTRIK CERES - KAGGA KAMMA, KOUE BOKKEVELD _____ VANAF TAXI STAANPLEK TE BERGSIGSTRAAT OP DIE BERG LINKS IN R303, REGS IN R355, REMHOOGTE, KLEIN FONTEIN, WELBEDAG, WELSAND, OU MUUR, ROTSTUIN, BRONAAR, BO-PLAAS, WELTEVREDE, MORESTER, SANDRIVIER, ROSENDAL, STARGROW, JONKERSHOEK, SNEEUKOP, GROOTRIVIER, GROENFONTEIN, RIETVLEI, KAGGA KAMMA ΕN TERUG OOR DIESELFDE ROETE. OP.8248583. (2) BAHUMI MARSHALL VUYISILE MV ID NO 5801045820087. (3) DISTRICT: WORCESTER. POSTAL ADDRESS: 875 MNGA AVENUE, ZWELETEMBA, WORCESTER, 6850. (4) NEW APPLICATION. (5) 1 X 15 PASSENGERS. (6) THE CONVEYANCE OF TAXI PASSENGERS. (7) AUTHORITY: 629 WORCESTER - WORCESTER _____ FROM TAXI RANK IN MUNNIKS ENGINE CENTRE AT GREY STREET WORCESTER TO POINTS WITHIN THE MUNICIPALITY OF WORCESTER AND RETURN TO MUNNIKS ENGINE CENTRE WORCESTER. A87 WORCESTER - BELLVILLE _____ FROM TAXI RANK AT TULBACH STREET WORCESTER INTO TRAPPE STREET RIGHT INTO TRAPPE STREET TILL N1 INTERSECTION LEFT INTO N1 ALONG N1 THROUGH THE TUNNEL TILL BELLVILLE/DURBANVILLE TURN OFF LEFT INTO TO TURN OFF LEFT INTO DURBAN ROAD ALONG DURBAN ROAD LEFT INTO STASIE ROAD TILL TAXI RANK AT BELLVILLE AND RETURN ALONG THE SAME ROUTE. H65 RAWSONVILLE - SLANGHOEK _____ FROM RAWSONVILLE POST OFFICE INTO RIEBEECK STREET LEFT ONTO THE DR1398 ROUTE CROSS THE OLD N1 TO SLANGHOEK AND RETURN. H66 RAWSONVILLE - VOORSORG - LOUWSHOEK _____

FROM RAWSONVILLE POST OFFICE CROSS INTO RIEBEECK STREET ONTO THE R43 WORCESTER ROAD, RIGHT WITH DR1389 TO VOORSORG AND LOUWSHOEK AND RETURN. H67 RAWSONVILLE - GOUDINI FROM RAWSONVILLE POST OFFICE CROSS INTO RIEBEECK STREET CROSS INTO OLD N1 TILL MAIN ROAD 298 GOUDINI AND RETURN. H68 RAWSONVILLE - WORCESTER ------FROM RAWSONVILLE POST OFFICE INTO RIEBEECK STREET TO WORCESTER WITH R43 WHICH BECOMES DURBAN STREET RIGHT INTO GREY STREET TO TAXI RANK AT MUNNIKS ENGIN CENTRE, WORCESTER AND RETURN. S10 WORCESTER - RAWSONVILLE _____ FROM WORCESTER MUNNIKS ENGIN CENTRE TAXI RANK RIGHT INTO GREY STREET RIGHT INTO DURBAN STREET ONTO R43 TO TAXI RANK IN RIEBEECK STREET, RAWSONVILLE POST OFFICE AND RETURN ALONG THE SAME ROUTE. R86 WORCESTER - BRANDWACHT _____ FROM TAXI RANK AT MUNNIK ENGIN CENTRE AT GREY STREET LEFT INTO HOOG STREET RIGHT INTO TRAPPER STREET TILL N1 INTERSECTION CROSS N1 TO BRANDWACHT TILL BRANDWACHT AND RETURN. R87 WORCESTER - BREERIVIER ------FROM TAXI RANK AT MUNNIK ENGIN CENTRE AT GREY STREET LEFT INTO RUSSEL STREET RIGHT INTO NAPIER STREET LEFT INTO HOOG STREET RIGHT INTO TRAPPER STREET TILL N1 INTERSECTION LEFT ONTO N1 RIGHT ONTO R43 TO OLIFANTSBERG GOUDINI BOTHASHAL BREERIVER AND RETURN. R88 WORCESTER - DE WET ------FROM TAXI RANK AT MUNNIK ENGIN CENTRE AT GREY STREET WORCESTER INTO ADDERLEY STREET RIGHT INTO HOOG STREET LEFT INTO N1 TILL DE WET AND RETURN LEFT CROSS N1 TURN LEFT CROSS THE BRIDGE AND SERVICE THE SURROUNDED FARMS OVERHEK FARMS AND RETURN ALONG THE SAME ROUTE TO MUNNIK ENGIN CENTRE AT GREY STREET WORCESTER. R90 WORCESTER - BOSSIESVELD _____ FROM TAXI RANK AT MUNNIK ENGIN CENTRE AT GREY STREET WORCESTER LEFT INTO DURBAN STREET LEFT ONTO R43 VILLIERSDORP PAN AANDEDOONS, KWAGGASKLOOF, MODDERGATE STETEIN TILL BOSSIESVELD FARMS AND RETURN WITH SAME ROUTE. R91 WORCESTER - HAMANSHOF SHOP FROM TAXI RANK AT MUNNIK ENGIN CENTRE AT GREY STREET WORCESTER LEFT INTO GREY STREET INTO AANDEDOORNS ROAD LEFT ONTO R43 TO VILLIERSDORP LEFT ONTO THE P1349 ROAD TILL HAMANSHOF SHOP AND RETURN ALONG THE SAME ROUTE RIGHT ONTO THE 01357 ROAD TO ALFALFA FARMS, HOUMOET FARMS AND RETURN ALONG THE SAME ROUTE. C39 WORCESTER - QUEENSTOWN _____ FROM TAXI RANK IN TULBAGH STREET WORCESTER, RIGHT INTO TULBAGH STREET, TEET INTO BARING STREET, LEFT INTO KERK STREET, LEFT INTO RIEBEECK STREET, RIGHT

ONTO N1, ALONG N1 TO BEAUFORT WEST, IN DONKIN STREET, RIGHT INTO VOORTEKKER STREET, INTO R61, ALONG R61 TO ABERDEEN, LEFT ONTO R57 TO GRAAFF REINET, INTO KOLLEGE STREET TO CHURCH STREET GRAAFF REINET, RIGHT TO CALEDON STREET, ALONG R57, THEN ALONG THE R61 TO CRADOCK, INTO MORTIMER STREET CRADOCK, ALONG R32 TO COOKHOUSE, BACK ALONG R32 TO CRADOCK, THEN ALONG R61 TO QUEENSTOWN, RIGHT INTO ROBERTSON ROAD, RIGHT INTO CALDERWOOD STREET TO TAXI RANK IN CALDERWOOD STREET QUEENSTOWN AND RETURN ALONG THE SAME ROUTE. F5 WORCESTER - MDANTSANE _____ FROM TAXI RANK IN TULBAGH STREET WORCESTER, LEFT INTO TULBAGH STREET, RIGHT INTO BARING STREET, LEFT INTO KERK STREET, LEFT INTO RIEBEECK STREET, RIGHT ONTO N1, ALONG N1 TO BEAUFORT WEST, RIGHT INTO R61, ALONG R61 TOWARDS GRAAFF REINETTE, TURN RIGHT TO PPORT ELIZABETH, THROUGH JANSENVILLE, SOMERSET EAST, ADELAIDE, FORT BEAUFORT, MADALA, ALICE, KING WILLIAMS TOWN TO MDANTSANE AND RETURN ALONG THE SAME ROUTE. C40 WORCESTER - COFFEE BAY _____ FROM TAXI RANK IN TULBAGH STREET WORCESTER, RIGHT INTO TULBAGH STREET, LEFT INTO BARING STREET, LEFT INTO KERK STREET, LEFT INTO RIEBEECK STREET, RIGHT ONTO N1, ALONG N1 TO BEAUFORT WEST, IN DONKIN STREET, RIGHT INTO VOORTEKKER STREET, INTO R61, ALONG R61 TO ABERDEEN, LEFT ONTO R57 TO GRAAFF REINET, INTO KOLLEGE STREET TO CHURCH STREET GRAAFF REINET, RIGHT TO CALEDON STREET, ALONG R57, THEN ALONG THE R61 TO CRADOCK, INTO MORTIMER STREET CRADOCK, ALONG R32 TO COOKHOUSE, BACK ALONG R32 TO CRADOCK, THEN ALONG R61 TO QUEENSTOWN, RIGHT INTO ROBERTSON ROAD, RIGHT INTO CALDERWOOD STREET TO TAXI RANK IN CALDERWOOD STREET QUEENSTOWN, RIGHT INTO CATHCART ROAD, ALONG R61 THROUGH COFIMVABA, ENCOBO, UMTATA TO COFFEE BAY AND RETURN ALONG THE SAME ROUTE. C41 WORCESTER - CALA _____ FROM TAXI RANK IN TULBAGH STREET WORCESTER, RIGHT INTO TULBAGH STREET, LEFT INTO BARING STREET, LEFT INTO KERK STREET, LEFT INTO RIEBEECK STREET, RIGHT ONTO N1, ALONG N1 TO BEAUFORT WEST, IN DONKIN STREET, RIGHT INTO VOORTEKKER STREET, INTO R61, ALONG R61 TO GRAAFF REINETT, ALONG R63 TO DIMBAZA, ONTO N2 TO KING WILLIAM'S TOWN, ALONG R30 TO QUEENSTOWN, ALONG R393 TO CALA AND RETURN ALONG THE SAME ROUTE. C42 WORCESTER - MOUNT FLETCHER _____ FROM TAXI RANK IN TULBAGH STREET WORCESTER, RIGHT INTO TULBAGH STREET, LEFT INTO BARING STREET, LEFT INTO KERK STREET, LEFT INTO RIEBEECK STREET, RIGHT ONTO N1, ALONG N1 TO HANOVER, RIGHT INTO R32 TO MIDDLEBURG, ALONG THE R56 TO MACLEAR, RIGHT ON R396 TO TSOLO, LEFT ONTO N2 TO HARDING, RETURN ONTO N2TO KOKSTAD, ONTO R56 TO MOUNT FLETCHER AND RETURN ALONG THE SAME ROUTE. C43 WORCESTER - IDUTYWA _____ FROM TAXI RANK IN TULBAGH STREET WORCESTER, RIGHT INTO TULBAGH STREET, LEFT INTO BARING STREET, OVER KERK STREET, LEFT INTO HIGH STREET, RIGHT ONTO R60 THROUGH ROBERTSON AND ASHTON, RIGHT TO SWELLENDAM, LEFT ONTO N2, ALONG N2 TO COLCHESTER, RIGHT INTO R72 TO EAST LONDON, LEFT ONTO N2 TO IDUTYWA AND RETURN ALONG THE SAME ROUTE. C44 WORCESTER - DORDRECHT _____ FROM TAXI RANK IN TULBAGH STREET WORCESTER, RIGHT INTO TULBAGH STREET, LEFT INTO BARING STREET, LEFT INTO KERK STREET, LEFT INTO RIEBEECK STREET, RIGHT ONTO N1, ALONG N1 TO BEAUFORT WEST, IN DONKIN STREET, RIGHT INTO VOORTEKKER STREET, INTO R61, ALONG R61 TO ABERDEEN, LEFT ONTO R57 TO GRAAFF REINET, INTO KOLLEGE STREET TO CHURCH STREET GRAAFF REINET, RIGHT TO CALEDON STREET, ALONG R57, THEN ALONG THE R61 TO CRADOCK, INTO MORTIMER STREET CRADOCK, ALONG R32 TO COOKHOUSE, LEFT ONTO R61 THROUGH TARKASTAD, LEFT INTO CATHCART ROAD, LEFT TO DORDRECHT TO TAXI RANK AT DORDRECHT AND RETURN ALONG THE SAME ROUTE. C45 WORCESTER - INDWE _____ FROM TAXI RANK IN TULBAGH STREET WORCESTER, RIGHT INTO TULBAGH STREET, LEFT INTO BARING STREET, LEFT INTO KERK STREET, LEFT INTO RIEBEECK STREET, RIGHT ONTO N1, ALONG N1 TO HANOVER, RIGHT INTO R32 TO MIDDELBURG, INTO R56 TO LADY FRERE, INTO R396 TO TAXI RANK IN INDWE AND RETURN ALONG THE SAME ROUTE. C46 WORCESTER - KING WILLIAMSTOWN _____ FROM TAXI RANK IN TULBAGH STREET WORCESTER, RIGHT INTO TULBAGH STREET, LEFT INTO BARING STREET, OVER KERK STREET, LEFT INTO HIGH STREET, RIGHT ONTO R60 THROUGH ROBERTSON AND ASHTON, RIGHT TO SWELLENDAM, LEFT ONTO N2, ALONG N2 TO TAXI RANK IN KING WILLIAMSTOWN AND RETURN ALONG THE SAME ROUTE. C47 WORCESTER - BUTTERWORTH _____ FROM TAXI RANK IN TULBAGH STREET WORCESTER, RIGHT INTO TULBAGH STREET, LEFT INTO BARING STREET, LEFT INTO KERK STREET, LEFT INTO RIEBEECK STREET, RIGHT ONTO N1, ALONG N1 TO BEAUFORT WEST, IN DONKIN STREET, RIGHT INTO VOORTEKKER STREET, INTO R61, ALONG R61 TO ABERDEEN, LEFT ONTO R57 TO GRAAFF-REINET, ALONG R57 TO TAXI RANK IN WELLOW VALLEY STREET BUTTERWORTH AND RETURN ALONG THE SAME ROUTE. C48 WORCESTER - STERKSPRUIT

FROM TAXI RANK IN TULBAGH STREET WORCESTER, RIGHT INTO TULBAGH STREET, LEFT INTO BARING STREET, LEFT INTO KERK STREET, LEFT INTO RIEBEECK STREET, RIGHT ONTO N1, ALONG N1 TO COLESBERG, RIGHT ONTO R58, ALONG R58 TO LADY GREY, INTO R605 TO TAXI RANK IN STERKSPRUIT AND RETURN ALONG THE SAME ROUTE. E82 WORCESTER - UMTATA FROM TAXI RANK IN TULBAGH STREET WORCESTER, LEFT INTO TULBAGH STREET, RIGHT INTO BARING STREET, LEFT INTO KERK STREET, LEFT INTO RIEBEECK STREET, RIGHT ONTO N1, ALONG N1 TO BEAUFORT WEST, IN DONKIN STREET, RIGHT INTO VOORTEKKER STREET, INTO R61, ALONG R61 TO ABERDEEN, LEFT ONTO R57 TO GRAAFF REINET, INTO KOLLEGE STREET TO CHURCH STREET GRAAFF REINET, RIGHT TO CALEDON STREET, ALONG R57, THEN ALONG THE R61 TO CRADOCK, INTO MORTIMER STREET CRADOCK, ALONG R32 TO COOKHOUSE, BACK ALONG R32 TO CRADOCK, THEN ALONG R61 TO QUEENSTOWN, RIGHT INTO ROBERTSON ROAD, RIGHT INTO CALDERWOOD STREET TO TAXI RANK IN CALDERWOOD STREET QUEENSTOWN, RIGHT INTO CATHCART ROAD, ALONG R61 TO TAXI RANK IN UMTATA AND RETURN ALONG THE SAME ROUTE. WORCESTER-LADY FRERE _____ VANAF MUNNIK HOU AREA WORCESTER REGS IN DURBANSTRAAT, LINKS IN RIEBEECKSTRAAT, REGS IN HOOGSTRAAT TOTO BY N1 VERBY DE DOORNS, TOUWSRIVIER, LAINSBURGBEAUFORT WES, MET N1 VIA COLESBURG, MIDDELBURG KAAP, STEYNBURG, DODRECHT, INDWE TOT BY LADY FRERE OP DIESELFDE ROETE WEER TERUG. WORCESTER-PORT ELIZABETH _____ VANAF TAXI RANK STAANPLEK TULBACHSTRAAT REGS IN FAIRBAINSTRAAT, LINKS IN HOOGSTRAAT, REGS IN R60 ROBERTSON, ASHTON, SWELLENDAM, LINKS IN N2, HEIDELBERG, RIVERSDAL, ALBERTINA, MOSSELBAAI, GEORGE, KNYSNA, PLETTENBERG IN PORT ELIZABETH DIESELFDE ROETE TERUG. WORCESTER-CERES _____ VANAF HOU AREA TULBACHSTRAAT WORCESTER REGS IN RABIEWEG, LINKS IN N1 REGS OP R43 REGS MITCHELLSPAS NA VOORTREKKERSTRAAT, LINKS IN VOSSTRAAT TE ATAANPLEK IN CERES EN TERUG MET DIESELFDE ROETE. WORCESTER-ASHTON _____ VANAF HOU AREA TULBACHSTRAAT WORCESTER REGS IN FAIRBAINSTRAAT, LINKS IN HOOGSTRAAT REGS IN R60 ROBERTSON PAD VERBY ROBERTSON TOT BY HOOFSTRAAT IN ASHTON POSKANTOOR EN TERUG OP DIESELFDE ROETE. WORCESTER-ROBERTSON _____ VANAF HOU AREA TULBACHSTRAAT WORCESTER REGS IN FAIRBAINSTRAAT, LINKS IN HOOGSTRAAT REGS R60 ROBERTSON PAD TOT BY ROTAR RANK IN ROBERTSON EN TERUG OP DIESELFDE ROETE. WORCESTER-VILLIERSDORP ------

VANAF TAXI STAANPLEK IN GREYSTRAAT REGOP IN DIE RIGTING VAN VILLIERSDORP

TOT IN BUITERNKANTSTRAAT BY DIE TAXI STAANPLEK IN VILLIERSDORP EN TERUG OP DIESELFDE ROETE. WORCESTER-HERMANUS _____ VANAF TAXI STAANPLEK IN GREYSTRAAT REGOP IN DIE RIGTING VAN VILLIERSDORP BY R43 DRAAI LINKS TOT OP DIE N2 DRAAI ONS REGS DAN WEER LINKS OP DIE R43 BY HAWSTON TOT BY HUURMOTOR STAANPLEK IN HERMANUS EN TERUG OP DIESELFDE ROETE. WORCESTER-GRABOUW _____ VANAF TAXI STAANPLEK IN GREYSTRAAT WORCESTER TOT IN DIE RIGTING VAN VILLIERSDORP OP DIE R43 IN VILLIERSDORP GAAN ONS DEUR DIE HOOFSTRAAT EN SLUIT AAN BY DIE R45 IN DIE RIGTING VAN GRABOUW VANAF R45 SLUIT ONS AAN BY DIE R321 TOT BY HULLE TAXI STAANPLEK IN WORCESTERSTRAAT IN GRABOUW EN TERUG OP DIESELFDE ROETE. OP.8248584. (2) BAHUMI MARSHALL VUYISILE MV ID NO 5801045820087. (3) DISTRICT: WORCESTER. POSTAL ADDRESS: 875 MNGA AVENUE, ZWELETEMBA, WORCESTER, 6850. (4) NEW APPLICATION. (5) 1 X 15 PASSENGERS. (6) THE CONVEYANCE OF TAXI PASSENGERS. (7) AUTHORITY: 629 WORCESTER - WORCESTER _____ FROM TAXI RANK IN MUNNIKS ENGINE CENTRE AT GREY STREET WORCESTER TO POINTS WITHIN THE MUNICIPALITY OF WORCESTER AND RETURN TO MUNNIKS ENGINE CENTRE WORCESTER. A87 WORCESTER - BELLVILLE FROM TAXI RANK AT TULBACH STREET WORCESTER INTO TRAPPE STREET RIGHT INTO TRAPPE STREET TILL N1 INTERSECTION LEFT INTO N1 ALONG N1 THROUGH THE TUNNEL TILL BELLVILLE/DURBANVILLE TURN OFF LEFT INTO TO TURN OFF LEFT INTO DURBAN ROAD ALONG DURBAN ROAD LEFT INTO STASIE ROAD TILL TAXI RANK AT BELLVILLE AND RETURN ALONG THE SAME ROUTE. H65 RAWSONVILLE - SLANGHOEK FROM RAWSONVILLE POST OFFICE INTO RIEBEECK STREET LEFT ONTO THE DR1398 ROUTE CROSS THE OLD N1 TO SLANGHOEK AND RETURN. H66 RAWSONVILLE - VOORSORG - LOUWSHOEK FROM RAWSONVILLE POST OFFICE CROSS INTO RIEBEECK STREET ONTO THE R43 WORCESTER ROAD, RIGHT WITH DR1389 TO VOORSORG AND LOUWSHOEK AND RETURN. H67 RAWSONVILLE - GOUDINI _____. FROM RAWSONVILLE POST OFFICE CROSS INTO RIEBEECK STREET CROSS INTO OLD N1 TILL MAIN ROAD 298 GOUDINI AND RETURN. H68 RAWSONVILLE - WORCESTER _____ FROM RAWSONVILLE POST OFFICE INTO RIEBEECK STREET TO WORCESTER WITH R43 WHICH BECOMES DURBAN STREET RIGHT INTO GREY STREET TO TAXI RANK AT MUNNIKS ENGIN CENTRE, WORCESTER AND RETURN. S10 WORCESTER - RAWSONVILLE FROM WORCESTER MUNNIKS ENGIN CENTRE TAXI RANK RIGHT INTO GREY STREET RIGHT

INTO DURBAN STREET ONTO R43 TO TAXI RANK IN RIEBEECK STREET, RAWSONVILLE POST OFFICE AND RETURN ALONG THE SAME ROUTE. R86 WORCESTER - BRANDWACHT _____ FROM TAXI RANK AT MUNNIK ENGIN CENTRE AT GREY STREET LEFT INTO HOOG STREET RIGHT INTO TRAPPER STREET TILL N1 INTERSECTION CROSS N1 TO BRANDWACHT TILL BRANDWACHT AND RETURN. R87 WORCESTER - BREERIVIER _____ FROM TAXI RANK AT MUNNIK ENGIN CENTRE AT GREY STREET LEFT INTO RUSSEL STREET RIGHT INTO NAPIER STREET LEFT INTO HOOG STREET RIGHT INTO TRAPPER STREET TILL N1 INTERSECTION LEFT ONTO N1 RIGHT ONTO R43 TO OLIFANTSBERG GOUDINI BOTHASHAL BREERIVER AND RETURN. R88 WORCESTER - DE WET _____ FROM TAXI RANK AT MUNNIK ENGIN CENTRE AT GREY STREET WORCESTER INTO ADDERLEY STREET RIGHT INTO HOOG STREET LEFT INTO N1 TILL DE WET AND RETURN LEFT CROSS N1 TURN LEFT CROSS THE BRIDGE AND SERVICE THE SURROUNDED FARMS OVERHEK FARMS AND RETURN ALONG THE SAME ROUTE TO MUNNIK ENGIN CENTRE AT GREY STREET WORCESTER. R90 WORCESTER - BOSSIESVELD ------FROM TAXI RANK AT MUNNIK ENGIN CENTRE AT GREY STREET WORCESTER LEFT INTO DURBAN STREET LEFT ONTO R43 VILLIERSDORP PAN AANDEDOONS, KWAGGASKLOOF, MODDERGATE STETEIN TILL BOSSIESVELD FARMS AND RETURN WITH SAME ROUTE. R91 WORCESTER - HAMANSHOF SHOP FROM TAXI RANK AT MUNNIK ENGIN CENTRE AT GREY STREET WORCESTER LEFT INTO GREY STREET INTO AANDEDOORNS ROAD LEFT ONTO R43 TO VILLIERSDORP LEFT ONTO THE P1349 ROAD TILL HAMANSHOF SHOP AND RETURN ALONG THE SAME ROUTE RIGHT ONTO THE 01357 ROAD TO ALFALFA FARMS, HOUMOET FARMS AND RETURN ALONG THE SAME ROUTE. C39 WORCESTER - QUEENSTOWN ------FROM TAXI RANK IN TULBAGH STREET WORCESTER, RIGHT INTO TULBAGH STREET, LEFT INTO BARING STREET, LEFT INTO KERK STREET, LEFT INTO RIEBEECK STREET, RIGHT ONTO N1, ALONG N1 TO BEAUFORT WEST, IN DONKIN STREET, RIGHT INTO VOORTEKKER STREET, INTO R61, ALONG R61 TO ABERDEEN, LEFT ONTO R57 TO GRAAFF REINET, INTO KOLLEGE STREET TO CHURCH STREET GRAAFF REINET, RIGHT TO CALEDON STREET, ALONG R57, THEN ALONG THE R61 TO CRADOCK, INTO MORTIMER STREET CRADOCK, ALONG R32 TO COOKHOUSE, BACK ALONG R32 TO CRADOCK, THEN ALONG R61 TO QUEENSTOWN, RIGHT INTO ROBERTSON ROAD, RIGHT INTO CALDERWOOD STREET TO TAXI RANK IN CALDERWOOD STREET QUEENSTOWN AND RETURN ALONG THE SAME ROUTE. F5 WORCESTER - MDANTSANE _____ FROM TAXI RANK IN TULBAGH STREET WORCESTER, LEFT INTO TULBAGH STREET, RIGHT INTO BARING STREET, LEFT INTO KERK STREET, LEFT INTO RIEBEECK STREET, RIGHT ONTO N1, ALONG N1 TO BEAUFORT WEST, RIGHT INTO R61, ALONG R61 TOWARDS

GRAAFF REINETTE, TURN RIGHT TO PPORT ELIZABETH, THROUGH JANSENVILLE, SOMERSET EAST, ADELAIDE, FORT BEAUFORT, MADALA, ALICE, KING WILLIAMS TOWN TO MDANTSANE AND RETURN ALONG THE SAME ROUTE. C40 WORCESTER - COFFEE BAY -------FROM TAXI RANK IN TULBAGH STREET WORCESTER, RIGHT INTO TULBAGH STREET, LEFT INTO BARING STREET, LEFT INTO KERK STREET, LEFT INTO RIEBEECK STREET, RIGHT ONTO N1, ALONG N1 TO BEAUFORT WEST, IN DONKIN STREET, RIGHT INTO VOORTEKKER STREET, INTO R61, ALONG R61 TO ABERDEEN, LEFT ONTO R57 TO GRAAFF REINET, INTO KOLLEGE STREET TO CHURCH STREET GRAAFF REINET, RIGHT TO CALEDON STREET, ALONG R57, THEN ALONG THE R61 TO CRADOCK, INTO MORTIMER STREET CRADOCK, ALONG R32 TO COOKHOUSE, BACK ALONG R32 TO CRADOCK, THEN ALONG R61 TO QUEENSTOWN, RIGHT INTO ROBERTSON ROAD, RIGHT INTO CALDERWOOD STREET TO TAXI RANK IN CALDERWOOD STREET QUEENSTOWN, RIGHT INTO CATHCART ROAD, ALONG R61 THROUGH COFIMVABA, ENCOBO, UMTATA TO COFFEE BAY AND RETURN ALONG THE SAME ROUTE. C41 WORCESTER - CALA ------FROM TAXI RANK IN TULBAGH STREET WORCESTER, RIGHT INTO TULBAGH STREET, LEFT INTO BARING STREET, LEFT INTO KERK STREET, LEFT INTO RIEBEECK STREET, RIGHT ONTO N1, ALONG N1 TO BEAUFORT WEST, IN DONKIN STREET, RIGHT INTO VOORTEKKER STREET, INTO R61, ALONG R61 TO GRAAFF REINETT, ALONG R63 TO DIMBAZA, ONTO N2 TO KING WILLIAM'S TOWN, ALONG R30 TO QUEENSTOWN, ALONG R393 TO CALA AND RETURN ALONG THE SAME ROUTE. C42 WORCESTER - MOUNT FLETCHER _____ FROM TAXI RANK IN TULBAGH STREET WORCESTER, RIGHT INTO TULBAGH STREET, LEFT INTO BARING STREET, LEFT INTO KERK STREET, LEFT INTO RIEBEECK STREET, RIGHT ONTO N1, ALONG N1 TO HANOVER, RIGHT INTO R32 TO MIDDLEBURG, ALONG THE R56 TO MACLEAR, RIGHT ON R396 TO TSOLO, LEFT ONTO N2 TO HARDING, RETURN ONTO N2TO KOKSTAD, ONTO R56 TO MOUNT FLETCHER AND RETURN ALONG THE SAME ROUTE. C43 WORCESTER - IDUTYWA _____ FROM TAXI RANK IN TULBAGH STREET WORCESTER, RIGHT INTO TULBAGH STREET, LEFT INTO BARING STREET, OVER KERK STREET, LEFT INTO HIGH STREET, RIGHT ONTO R60 THROUGH ROBERTSON AND ASHTON, RIGHT TO SWELLENDAM, LEFT ONTO N2, ALONG N2 TO COLCHESTER, RIGHT INTO R72 TO EAST LONDON, LEFT ONTO N2 TO IDUTYWA AND RETURN ALONG THE SAME ROUTE. C44 WORCESTER - DORDRECHT _____ FROM TAXI RANK IN TULBAGH STREET WORCESTER, RIGHT INTO TULBAGH STREET, LEFT INTO BARING STREET, LEFT INTO KERK STREET, LEFT INTO RIEBEECK STREET, RIGHT

ONTO N1, ALONG N1 TO BEAUFORT WEST, IN DONKIN STREET, RIGHT INTO VOORTEKKER STREET, INTO R61, ALONG R61 TO ABERDEEN, LEFT ONTO R57 TO GRAAFF REINET, INTO KOLLEGE STREET TO CHURCH STREET GRAAFF REINET, RIGHT TO CALEDON STREET, ALONG R57, THEN ALONG THE R61 TO CRADOCK, INTO MORTIMER STREET CRADOCK, ALONG R32 TO COOKHOUSE, LEFT ONTO R61 THROUGH TARKASTAD, LEFT TNTO CATHCART ROAD, LEFT TO DORDRECHT TO TAXI RANK AT DORDRECHT AND RETURN ALONG THE SAME ROUTE. C45 WORCESTER - INDWE _____ FROM TAXI RANK IN TULBAGH STREET WORCESTER, RIGHT INTO TULBAGH STREET, LEFT INTO BARING STREET, LEFT INTO KERK STREET, LEFT INTO RIEBEECK STREET, RIGHT ONTO N1, ALONG N1 TO HANOVER, RIGHT INTO R32 TO MIDDELBURG, INTO R56 TO LADY FRERE, INTO R396 TO TAXI RANK IN INDWE AND RETURN ALONG THE SAME ROUTE. C46 WORCESTER - KING WILLIAMSTOWN _____ FROM TAXI RANK IN TULBAGH STREET WORCESTER, RIGHT INTO TULBAGH STREET, LEFT INTO BARING STREET, OVER KERK STREET, LEFT INTO HIGH STREET, RIGHT ONTO R60 THROUGH ROBERTSON AND ASHTON, RIGHT TO SWELLENDAM, LEFT ONTO N2, ALONG N2 TO TAXI RANK IN KING WILLIAMSTOWN AND RETURN ALONG THE SAME ROUTE. C47 WORCESTER - BUTTERWORTH _____ FROM TAXI RANK IN TULBAGH STREET WORCESTER, RIGHT INTO TULBAGH STREET, LEFT INTO BARING STREET, LEFT INTO KERK STREET, LEFT INTO RIEBEECK STREET, RIGHT ONTO N1, ALONG N1 TO BEAUFORT WEST, IN DONKIN STREET, RIGHT INTO VOORTEKKER STREET, INTO R61, ALONG R61 TO ABERDEEN, LEFT ONTO R57 TO GRAAFF-REINET, ALONG R57 TO TAXI RANK IN WELLOW VALLEY STREET BUTTERWORTH AND RETURN ALONG THE SAME ROUTE. C48 WORCESTER - STERKSPRUIT ------FROM TAXI RANK IN TULBAGH STREET WORCESTER, RIGHT INTO TULBAGH STREET, LEFT INTO BARING STREET, LEFT INTO KERK STREET, LEFT INTO RIEBEECK STREET, RIGHT ONTO N1, ALONG N1 TO COLESBERG, RIGHT ONTO R58, ALONG R58 TO LADY GREY, INTO R605 TO TAXI RANK IN STERKSPRUIT AND RETURN ALONG THE SAME ROUTE. E82 WORCESTER - UMTATA ------FROM TAXI RANK IN TULBAGH STREET WORCESTER, LEFT INTO TULBAGH STREET, RIGHT INTO BARING STREET, LEFT INTO KERK STREET, LEFT INTO RIEBEECK STREET, RIGHT ONTO N1, ALONG N1 TO BEAUFORT WEST, IN DONKIN STREET, RIGHT INTO VOORTEKKER STREET, INTO R61, ALONG R61 TO ABERDEEN, LEFT ONTO R57 TO GRAAFF REINET, INTO KOLLEGE STREET TO CHURCH STREET GRAAFF REINET, RIGHT TO CALEDON STREET, ALONG R57, THEN ALONG THE R61 TO CRADOCK, INTO MORTIMER STREET

CRADOCK, ALONG R32 TO COOKHOUSE, BACK ALONG R32 TO CRADOCK, THEN ALONG R61 TO QUEENSTOWN, RIGHT INTO ROBERTSON ROAD, RIGHT INTO CALDERWOOD STREET TO TAXI RANK IN CALDERWOOD STREET QUEENSTOWN, RIGHT INTO CATHCART ROAD, ALONG R61 TO TAXI RANK IN UMTATA AND RETURN ALONG THE SAME ROUTE. WORCESTER-LADY FRERE _____ VANAF MUNNIK HOU AREA WORCESTER REGS IN DURBANSTRAAT, LINKS IN RIEBEECKSTRAAT, REGS IN HOOGSTRAAT TOTO BY N1 VERBY DE DOORNS, TOUWSRIVIER, LAINSBURGBEAUFORT WES, MET N1 VIA COLESBURG, MIDDELBURG KAAP, STEYNBURG, DODRECHT, INDWE TOT BY LADY FRERE OP DIESELFDE ROETE WEER TERUG. WORCESTER-PORT ELIZABETH _____ VANAF TAXI RANK STAANPLEK TULBACHSTRAAT REGS IN FAIRBAINSTRAAT, LINKS IN HOOGSTRAAT, REGS IN R60 ROBERTSON, ASHTON, SWELLENDAM, LINKS IN N2, HEIDELBERG, RIVERSDAL, ALBERTINA, MOSSELBAAI, GEORGE, KNYSNA, PLETTENBERG IN PORT ELIZABETH DIESELFDE ROETE TERUG. WORCESTER-CERES _____ VANAF HOU AREA TULBACHSTRAAT WORCESTER REGS IN RABIEWEG, LINKS IN N1 REGS OP R43 REGS MITCHELLSPAS NA VOORTREKKERSTRAAT, LINKS IN VOSSTRAAT TE ATAANPLEK IN CERES EN TERUG MET DIESELFDE ROETE. WORCESTER-ASHTON -----VANAF HOU AREA TULBACHSTRAAT WORCESTER REGS IN FAIRBAINSTRAAT, LINKS IN HOOGSTRAAT REGS IN R60 ROBERTSON PAD VERBY ROBERTSON TOT BY HOOFSTRAAT IN ASHTON POSKANTOOR EN TERUG OP DIESELFDE ROETE. WORCESTER-ROBERTSON _____ VANAF HOU AREA TULBACHSTRAAT WORCESTER REGS IN FAIRBAINSTRAAT, LINKS IN HOOGSTRAAT REGS R60 ROBERTSON PAD TOT BY ROTAR RANK IN ROBERTSON EN TERUG OP DIESELFDE ROETE. WORCESTER-VILLIERSDORP _____ VANAF TAXI STAANPLEK IN GREYSTRAAT REGOP IN DIE RIGTING VAN VILLIERSDORP TOT IN BUITERNKANTSTRAAT BY DIE TAXI STAANPLEK IN VILLIERSDORP EN TERUG OP DIESELFDE ROETE. WORCESTER-HERMANUS ------VANAF TAXI STAANPLEK IN GREYSTRAAT REGOP IN DIE RIGTING VAN VILLIERSDORP BY R43 DRAAI LINKS TOT OP DIE N2 DRAAI ONS REGS DAN WEER LINKS OP DIE R43 BY HAWSTON TOT BY HUURMOTOR STAANPLEK IN HERMANUS EN TERUG OP DIESELFDE ROETE. WORCESTER-GRABOUW _____ VANAF TAXI STAANPLEK IN GREYSTRAAT WORCESTER TOT IN DIE RIGTING VAN VILLIERSDORP OP DIE R43 IN VILLIERSDORP GAAN ONS DEUR DIE HOOFSTRAAT EN

SLUIT AAN BY DIE R45 IN VILLIERSDORF GAAN ONS DEGR DIE HOOFSTRAAT EN BY DIE R321 TOT BY HULLE TAXI STAANPLEK IN WORCESTERSTRAAT IN GRABOUW EN TERUG OP DIESELFDE ROETE.

OP.8248588. (2) ORRIE PREMILLA RAJAMBAL FARANAAZ PRF ID NO 5804060989084. (3) DISTRICT: GANYESA. POSTAL ADDRESS: 29 ARIXOMA ROAD, THORNTON, 7460.

(4) NEW APPLICATION. (5) 1 X 6 PASSENGERS. (6) THE CONVEYANCE OF OTHER. (7) AUTHORITY: TOURIST SERVICE _____ WITH PICK UP POINTS WITHIN A RADIUS OF 50KM FROM PLACE OF BUSINESS SITUATED AT 29 ARIXOMA ROAD, THORNTON 7460 TO POINTS WITHIN THE WESTERN CAPE AND RETURN. OP.8248590. (2) AKIM LM ID NO 6906210211084. (3) DISTRICT: BELLVILLE. POSTAL ADDRESS: 5 MIMIOSA CRESENT, BELHAR, BELHAR, 7493. (4) NEW APPLICATION. (5) 1 X 14 PASSENGERS. (6) THE CONVEYANCE OF OTHER. (7) AUTHORITY: SCHOLAR SERVICE _____ FROM PLAC OF RESIDENCE TO RESPECTIVE SCHOOLS NAMELY, ST. AUGUSTINES, ERICA PRIMARY, BELVUE PRIMARY AND BELHAR PRIMARY AND RETURN. TIME TABLE _____ 06:00 - 08:00 MORNINGS 12:00 - 03:30 AFTERNOON OP.8248592. (2) EDWARDS JULIA J ID NO 6706180082089. (3) DISTRICT: SOMERSET WEST. POSTAL ADDRESS: SIR LOWRY'S PASS, 7133 C/O MR G J SPEELMAN P O BOX 328, ELSIES RIVER, 7490. (4) NEW APPLICATION. (5) 1 X 7 PASSENGERS. (6) THE CONVEYANCE OF OTHER. (7) AUTHORITY: CHARTER SERVICE FROM PLACE OF BUSINESS SITUATED IN SIR LOWRY'S PASS IN A PICK UP RADIUS OF 20 KILOMETERS TO POINTS WITHIN THE WESTERN CAPE AND RETURN. OP.8248596. (2) VAN WYK HARRY JONATHAN HJ ID NO 6103105064089. (3) DISTRICT: GANYESA. POSTAL ADDRESS: 3 MOUNTAIN ROAD, MATROOSFONTEIN, 7490. (4) NEW APPLICATION. (5) 1 X 15 PASSENGERS. (6) THE CONVEYANCE OF TAXI PASSENGERS. (7) AUTHORITY: OP.8248612. (2) MKONTO LV ID NO 5103050536082. (3) DISTRICT: WYNBERG. POSTAL ADDRESS: P O BOX 102, NYANGA, NYANGA, 7755. (4) NEW APPLICATION. (5) 1 X 10 PASSENGERS. (6) THE CONVEYANCE OF OTHER. (7) AUTHORITY: SCHOLAR SERVICE _____ FROM PLACE OF BUSINESS PICK UP SCHOLARS OR LEARNERS FROM NYANGA, GUGULETHU AND PHILLIPHI TO THEIR PLACE OF STUDYING IN ATHLONE AND MOWBRAY (REGINA COELI CATHOLIC SCHOOL, NORMA ROAD PRIMARY SCHOOL, WELCOME PRIMARY, EARY LEARNING CENTRE) AND RETURN. TIME TABLE _____ 05:30 - 09:00 AM 13:00 - 17:30 PM OP.8248636. (2) KERMIS H H ID NO 5211265023083. (3) DISTRICT: PAARL. POSTAL ADDRESS: 21 DAHBAT SLOT, NEW ORLEANS, PAARL, 7646. (4) NEW APPLICATION. (5) 1 X 15 PASSENGERS. (6) THE CONVEYANCE OF OTHER. (7) AUTHORITY: SCHOLAR SERVICE

FROM RESIDENCE IN GROENHEUWEL TO PRIMARY SCHOOL NOORD EIND AND RETURN ALONG THE SAME ROUTE. TIME TABLE _____ MORNINGS: 06H30 - 07H30 AFTERNOON: 14H15 - 15H00 CHARTER SERVIVE _____ FROM PICK UP POINTS WITHIN A RADIUS OF 20KM FROM PLACE OF BUSINESS SITUATED AT 21 DAHBAT SLOT, NEW ORLRENS , PAARL TO POINTS WITHIN THE R.S.A AND RETURN ALONG THE SAME ROUTE. WORKERS _____ FROM THEIR HOMES SITUATED AT WELLINGTON, PAARL, TO PAARL VALLEY GOLF ESTATES AND BOSCHENMEER GOLF ESTATE AND RETURN ALONG THE SAME ROUTE. TIME TABLE _____ MORNINGS: 06H30 - 08H00 AFTERNOONS: 16H00 - 17H30 OP.8248637. (2) KERMIS H H ID NO 5211265023083. (3) DISTRICT: PAARL. POSTAL ADDRESS: 21 DAHBAT SLOT, NEW ORLEANS, PAARL, 7646. (4) NEW APPLICATION. (5) 1 X 15 PASSENGERS. (6) THE CONVEYANCE OF OTHER. (7) AUTHORITY: CHARTER SERVICE _____ FROM PICK UP POINTS WITHIN A RADIUS OF 20KM FROM PLACE OF BUSINESS SITUATED AT 21 DAHBAT SLOT, NEW ORLEANS, PAARL TO POINTS WITHIN THE R.S.A AND RETURN ALONG THE SAME ROUTE. SCHOLARS SERVICE _____ FROM RESIDENCE IN GROENHEUWEL TO PRIMARY SCHOOL NOORD EIND AND RETURN ALONG THE SAME ROUTE. TIME TABLE _____ MORNINGS: 06H30 - 07H30 AFTERNOONS: 14H15 - 15H00 WORKERS _____ FROM THEIR HOMES SITUATED AT WELLINGTON, PAARL TO PAARL VALLEY GOLF ESTATES AND BOSCHENMEER GOLF ESTATE AND RETURN ALONG THE SAME ROUTE. TIME TABLE _____ MORNING: 06H30 - 08H00 AFTERNOON: 16H00 - 17H30

OP.8248647. (2) VAN KERWEL DEON D ID NO 6209045032084. (3) DISTRICT: STELLENBOSCH. POSTAL ADDRESS: BOTMANSKOPWEG 55, IDASVALLEI, STELLENBOSCH, 7600 C/O MR G J SPEELMAN P O BOX 328, ELSIES RIVER, 7490. (4) NEW APPLICATION. (5) 1 X 13 PASSENGERS. (6) THE CONVEYANCE OF OTHER. (7) AUTHORITY: STAFF SERVICE _____ FROM IDASVALLEY STELLENBOSCH WITHIN A PICK UP RADIUS OF 10KM TO EIKENHOF POULTRY FARM AND DE JONKER SPAR, STELLENBOSCH AND RETURN. TIME TABLE _____ PICK UP 05H00 / 13H30 / 22H30 DROP OFF 06H45 / 14H00 / 23H00 SCHOLAR SERVICE _____ FROM PLACE OF BUSINESS SITUATED AT IDASVALLEY STELLENBOSCH WITH A PICK UP RADIUS OF 5KM TO STELLENBOSCH HIGH SCHOOL AND RETURN. TIME TABLE _____ PICK UP 06H00 / 14H30 DROP OFF 07H45 / 15H30 OP.8248650. (2) LOUW JOHN PAULUS JP ID NO 6502165242081. (3) DISTRICT: KUILSRIVIER. POSTAL ADDRESS: 5 SABI COURT, LEIDEN, DELFT, 7100 C/O MASI TAXI ASSOCIATION FISH HOEK P O BOX 1400, MASIPHUMELELE, FISH HOEK, 7974. (4) NEW APPLICATION. (5) 1 X 14 PASSENGERS. (6) THE CONVEYANCE OF OTHER. (7) AUTHORITY: CHARTER SERVICE _____ FROM PICK UP POINTS WITHIN A RADIUS OF 35 KM FROM PLACE OF BUSINESS SITUATED AT 5 SABI COURT LEIDEN DELFT TO POINTS WITHIN THE RSA AND RETURN. OP.8248667. (2) SAULS GEORGE G ID NO 6001115111082. (3) DISTRICT: KUILSRIVIER. POSTAL ADDRESS: 30 LENTELYS STREET, VOORBRUG, DELFT, 7100. (4) NEW APPLICATION. (5) 1 X 50 PASSENGERS. (6) THE CONVEYANCE OF PERSONS ON A PARTICULAR BUS ROUTE. (7) AUTHORITY: CHARTER SERVICE _____ FROM PLACE OF BUSINESS SITUATED IN DELFT WITHIN A PICK UP RADIUS OF 30KM TΟ POINTS WITHIN THE RSA AND RETURN. SCHOLAR SERVICE _____ FROM PLACE OF BUSINESS SITUATED IN DELFT WITHIN A PICK UP RADIUS OF 10KM ТО STELLENZICHT HIGH AND WEBER GEDENK PRIMARY SCHOOL STELLENBOSCH AND RETURN. TIME TABLE _____ PICK UP 06H30 / 13H30 DROP OFF 07H30 / 15H30 OP.8248719. (2) NGWENYA SIYANDA S ID NO 7209106131089. (3) DISTRICT: BELLVILLE. POSTAL ADDRESS: NO 19 SPRIGG STREET, PROTEA PINES, KRAAIFONTEIN, 7570. (4) NEW APPLICATION. (5) 1 X 14 PASSENGERS. (6) THE CONVEYANCE OF OTHER. (7) AUTHORITY: CHARTER SERVICE _____ FROM PICK UP POINTS WITHIN 25KM RADIUS FROM PLACE OF BUSINESS SITUATED AT NO 19 SPRIGG STREET PROTEA PINES KRAAIFONTEIN TO PLACES WITHIN RSA AND

RETURN.

OP.8248756. (2) KHUMLA TAMSANQA OBED ID NO 7009145761080. (3) DISTRICT: WYNBERG. POSTAL ADDRESS: 185 ZUZANI, SITE B, KHAYELITSHA, 7784. (4) NEW APPLICATION. (5) 1 X 14 PASSENGERS. (6) THE CONVEYANCE OF OTHER. (7) AUTHORITY: CHARTER SERVICE FROM PLACE OF BUSINESS SITUATED AT NO.5 NGOYE STREET KHAYELITSHA WITH A PICK UP RADIUS OF 70KM TO POINTS WITHIN THE REPUBLIC OF SOUTH AFRICA AND RETURN.

Printed by and obtainable from the Government Printer, Bosman Street, Private Bag X85, Pretoria, 0001 Publications: Tel: (012) 334-4508, 334-4509, 334-4510 Advertisements: Tel: (012) 334-4673, 334-4674, 334-4504 Subscriptions: Tel: (012) 334-4735, 334-4736, 334-4737 Cape Town Branch: Tel: (021) 465-7531 Gedruk deur en verkrygbaar by die Staatsdrukker, Bosmanstraat, Privaatsak X85, Pretoria, 0001 Publikasies: Tel: (012) 334-4508, 334-4509, 334-4510 Advertensies: Tel: (012) 334-4673, 334-4674, 334-4504 Subskripsies: Tel: (012) 334-4735, 334-4736, 334-4737 Kaapstad-tak: Tel: (021) 465-7531